

DEPARTMENT OF PLANNING AND DEVELOPMENT CITY OF CHICAGO

MEMORANDUM

To: The Honorable Pat Dowell

Chairman, Committee on the Budget and Government Operations

From: Maurice D. Cox

Commissioner

Department of Planning and Development

CC: Tiffany Sostrin

Mayor's Office of Intergovernmental Affairs

Date: November 12, 2019

Re: Request for Information from Annual Appropriation Committee Hearing

ID#: 54-01 TODs

The attached information is in response to questions posed at our department's hearing on November 7, 2019 to discuss the proposed 2020 budget.

Alderman Thompson asked for a breakdown of TODs on bus routes since 2016.

The below projects have been approved for the indicated parking reductions due to their proximity to a bus line in the Transit-Served Location ordinance.

- 1447 W Superior St (27th Ward); 16-unit project with a 100% parking reduction.
- 1445 N Ashland Ave (2nd Ward); 12-unit project with a 50% parking reduction.
- 1246 W Chicago Av (27th Ward); 5-unit project with a 40% parking reduction.
- 155-59 W North Ave (27th Ward); 35-unit project with a 60% parking reduction.

As always, please let me know if you have any further questions.



DEPARTMENT OF PLANNING AND DEVELOPMENT CITY OF CHICAGO

MEMORANDUM

To: The Honorable Pat Dowell

Chairman, Committee on the Budget and Government Operations

From: Maurice D. Cox

Commissioner

Department of Planning and Development

CC: Tiffany Sostrin

Mayor's Office of Intergovernmental Affairs

Date: November 12, 2019

Re: Request for Information from Annual Appropriation Committee Hearing

ID#: 54-02 Vacant Land

The attached information is in response to questions posed at our department's hearing on November 7, 2019 to discuss the proposed 2020 budget.

Alderman Thompson asked for a list of City-owned vacant land by ward.

The requested information is contained in the attached document to this memo. Therefore, please refer to the attachment.

Note, DPD maintains a sortable list of city-owned properties in the 'City Owned Land System' (COLS). This database is available to the public here:

https://www.chicago.gov/city/en/depts/dcd/supp info/city-owned land inventory.html

Because the database is regularly updated, we encourage aldermen and their staff to work from the above online version of the list, rather than a static spreadsheet.

As always, please let me know if you have any further questions.

| Property Identification Number | | | Building | | rd Community Area | Deed Status | Date Property Was Purchased | |
|------------------------------------------|--------------------------------------------|--------------------------------|----------|-----------------|----------------------------------------|----------------------------------|-----------------------------|---|
| 13-35-409-034-0000 17-07-222-024-0000 | 1852 N SPAULDING AVE 526 N PAULINA ST | Owned by City Owned by City | - | RS-3 RS-3 | 1 LOGAN SQUARE 1 WEST TOWN | Verified Unverified | 9/26/1994 | - |
| 13-36-408-028-0000 | 2428 W CORTLAND ST | Owned by City | Υ | RS-3 | 1 LOGAN SQUARE | Verified | 06/20/1897 | = |
| 13-36-402-010-0000 | 2637 W ARMITAGE AVE | Owned by City | - | B3-1 | 1 LOGAN SQUARE | Verified | 1/27/1976 | = |
| 13-36-428-031-0000 | 2622 W NORTH AVE | Owned by City | - | B3-2 | 1 WEST TOWN | Verified | 7/31/1981 | - |
| 17-06-222-019-0000 17-07-222-003-0000 | 1718 W ELLEN ST 535 N HERMITAGE AVE | Owned by City Owned by City | - | C1-2 C1-3 | 1 WEST TOWN 1 WEST TOWN | Unverified Verified | 2/8/2002 | - |
| 17-07-214-044-0000 | 1712 W OHIO ST | Owned by City | - | RS-3 | 1 WEST TOWN | Partially Verified | - | = |
| 14-32-317-007-0000 | 1324 W CONCORD PL | Owned by City | - | M3-3 | 2 WEST TOWN | Unverified | - | - |
| 14-33-422-054-0000 | 220 W NORTH AVE | Owned by City | - | PD 89 | 2 LINCOLN PARK | Unverified | - | = |
| 14-33-313-063-0000 | 1616 N BURLING ST 218 W NORTH AVE | Owned by City | - | RM-4.5 PD 89 | 2 LINCOLN PARK 2 LINCOLN PARK | Verified | 11/19/1982 | = |
| 14-33-422-055-0000 14-32-317-014-0000 | 1684 N THROOP ST | Owned by City Owned by City | - | M3-3 | 2 WEST TOWN | Unverified Partially Verified | 6/25/1991 | - |
| 14-32-311-008-0000 | 1685 N THROOP ST | Owned by City | - | M3-3 | 2 WEST TOWN | Partially Verified | 6/25/1991 | |
| 20-03-407-036-0000 | 4430 S VINCENNES AVE | Owned by City | - | RM-5 | 3 GRAND BOULEVARD | Unverified | - | - |
| 20-03-209-058-0000 | 4014 S VINCENNES AVE | Owned by City | - | RT-4 | 3 GRAND BOULEVARD | Unverified | - | - |
| 20-03-322-023-0000 20-03-400-017-0000 | 4636 S CALUMET AVE 417 E 43RD ST | Owned by City Owned by City | - | RM-5 B3-3 | 3 GRAND BOULEVARD 3 GRAND BOULEVARD | Unverified Unverified | - | - |
| 20-03-400-017-0000 | 435 E 43RD ST | Owned by City | - | B3-3 | 3 GRAND BOULEVARD | Verified | 3/25/1999 | - |
| 20-04-416-030-0000 | 4462 S WELLS ST | Owned by City | - | RS-3 | 3 FULLER PARK | Verified | 1/4/1972 | |
| 20-03-310-020-0000 | 4412 S CALUMET AVE | Owned by City | - | RM-5 | 3 GRAND BOULEVARD | Unverified | = | = |
| 20-03-314-019-0000 | 4512 S INDIANA AVE | Owned by City | - | RM-5 | 3 GRAND BOULEVARD | Unverified | = | = |
| 20-03-308-016-0000 20-03-302-019-0000 | 4404 S INDIANA AVE 4338 S INDIANA AVE | Owned by City Owned by City | - | RM-5 RM-5 | 3 GRAND BOULEVARD 3 GRAND BOULEVARD | Unverified Unverified | - | - |
| 20-03-303-024-0000 | 4342 S PRAIRIE AVE | Owned by City | - | RM-5 | 3 GRAND BOULEVARD | Unverified | - | - |
| 20-03-304-023-0000 | 4357 S PRAIRIE AVE | Owned by City | - | RM-5 | 3 GRAND BOULEVARD | Unverified | - | - |
| 20-03-424-001-0000 | 4635 S VINCENNES AVE | Owned by City | - | RM-5 | 3 GRAND BOULEVARD | Verified | 6/11/1974 | - |
| 20-03-418-052-0000 | 4556 S CHAMPLAIN AVE | Owned by City | - | RT-4 | 3 GRAND BOULEVARD | Unverified | Ē | = |
| 20-03-421-007-0000 17-34-322-019-0000 | 433 E 46TH ST 3831 S WABASH AVE | Owned by City Owned by City | - | RM-5 RM-5 | 3 GRAND BOULEVARD 3 DOUGLAS | Unverified Verified | 5/23/2006 | - |
| 20-03-304-003-0000 | 4309 S PRAIRIE AVE | Owned by City | - | B2-3 | 3 GRAND BOULEVARD | Verified | 3/22/1991 | |
| 20-09-219-037-0000 | 5032 S WELLS ST | Owned by City | - | B1-1 | 3 FULLER PARK | Verified | 8/11/2016 | |
| 17-34-321-026-0000 | 3812 S WABASH AVE | Owned by City | - | RM-5 | 3 DOUGLAS | Verified | 3/26/1991 | |
| 20-10-309-058-0000 20-09-219-046-0000 | 5436 S MICHIGAN AVE 240 W 51ST ST | Owned by City | - | RM-5 B1-1 | 3 WASHINGTON PARK 3 FULLER PARK | Verified Verified | 9/24/1999 5/16/2000 | |
| 20-09-219-044-0000 | 5052 S WELLS ST | Owned by City Owned by City | - | B1-1 | 3 FULLER PARK | Verified | 9/20/2000 | |
| 20-09-219-043-0000 | 5050 S WELLS ST | Owned by City | - | B1-1 | 3 FULLER PARK | Verified | 11/9/1989 | |
| 17-34-321-027-0000 | 3820 S WABASH AVE | Owned by City | - | RM-5 | 3 DOUGLAS | Verified | 3/26/1991 | |
| 20-03-109-022-0000 | 4055 S INDIANA AVE | Owned by City | - | RM-5 | 3 GRAND BOULEVARD | Verified | 5/24/1999 | |
| 20-10-311-008-0000 20-03-304-008-0000 | 5325 S INDIANA AVE 4319 S PRAIRIE AVE | Owned by City Owned by City | - | RM-5 RM-5 | 3 WASHINGTON PARK 3 GRAND BOULEVARD | Verified Verified | 1/17/2001 3/24/1982 | |
| 20-04-223-006-0000 | 4145 S WELLS ST | Owned by City | - | RS-3 | 3 FULLER PARK | Verified | 6/4/2004 | |
| 20-03-304-024-0000 | 321 E 43RD ST | Owned by City | - | RM-5 | 3 GRAND BOULEVARD | Verified | 3/19/1991 | |
| 20-10-303-023-0000 | 5252 S INDIANA AVE | Owned by City | - | RM-5 | 3 WASHINGTON PARK | Verified | 2/23/1998 | |
| 17-34-326-010-0000 | 3823 S GILES AVE | Owned by City | - | RM-5 | 3 DOUGLAS | Partially Verified | 10/20/1970 | - |
| 20-16-206-015-0000 20-16-207-025-0000 | 5529 S PERRY AVE 5613 S LAFAYETTE AVE | Owned by City Owned by City | - | RS-3 RS-3 | 3 WASHINGTON PARK 3 WASHINGTON PARK | Unverified Unverified | - | - |
| 20-16-207-037-0000 | 5645 S LAFAYETTE AVE | Owned by City | - | RS-3 | 3 WASHINGTON PARK | Unverified | - | - |
| 20-16-207-039-0000 | 5651 S LAFAYETTE AVE | Owned by City | - | RS-3 | 3 WASHINGTON PARK | Unverified | - | - |
| 20-16-207-041-0000 | 5657 S LAFAYETTE AVE | Owned by City | - | RS-3 | 3 WASHINGTON PARK | Unverified | - | - |
| 17-34-120-039-0000 | 3447 S INDIANA AVE | Owned by City | - | RS-3 | 3 DOUGLAS | Unverified | - | - |
| 20-04-407-043-0000 17-34-323-011-0000 | 4345 S SHIELDS AVE 3767 S MICHIGAN AVE | Owned by City Owned by City | - | RS-3 C1-3 | 3 FULLER PARK 3 DOUGLAS | Unverified Unverified | - | - |
| 20-03-407-016-0000 | 444 E 45TH ST | Owned by City | - | RM-5 | 3 GRAND BOULEVARD | Unverified | - | - |
| 17-34-309-050-0000 | 3663 S INDIANA AVE | Owned by City | - | RM-5 | 3 DOUGLAS | Unverified | - | - |
| 20-09-201-046-0000 | 4728 S PRINCETON AVE | Owned by City | - | RS-3 | 3 FULLER PARK | Unverified | - | - |
| 20-09-201-068-0000 | 4816 S PRINCETON AVE | Owned by City | - | RS-3 | 3 FULLER PARK | Unverified Unverified | = | - |
| 20-10-116-001-0000 20-10-116-017-0000 | 4901 S PRAIRIE AVE 4959 S PRAIRIE AVE | Owned by City Owned by City | - | RM-5 RM-5 | 3 GRAND BOULEVARD 3 GRAND BOULEVARD | Unverified | - | - |
| 20-10-121-032-0000 | 5042 S PRAIRIE AVE | Owned by City | - | C2-3 | 3 GRAND BOULEVARD | Verified | 1/30/1997 | = |
| 20-10-122-012-0000 | 5010 S CALUMET AVE | Owned by City | - | RM-5 | 3 GRAND BOULEVARD | Unverified | - | = |
| 20-10-310-006-0000 | 5323 S MICHIGAN AVE | Owned by City | - | RM-5 | 3 WASHINGTON PARK | Unverified | = | = |
| 20-09-212-014-0000 | 4903 S PRINCETON AVE 5035 S SHIELDS AVE | Owned by City | - | RS-3 | 3 FULLER PARK | Unverified | - | = |
| 20-09-218-015-0000 20-09-218-029-0000 | 5022 S PRINCETON AVE | Owned by City Owned by City | - | RS-3 RS-3 | 3 FULLER PARK 3 FULLER PARK | Unverified Unverified | - | - |
| 20-09-218-030-0000 | 5026 S PRINCETON AVE | Owned by City | - | RS-3 | 3 FULLER PARK | Unverified | Ē | = |
| 20-09-218-035-0000 | 5036 S PRINCETON AVE | Owned by City | - | RS-3 | 3 FULLER PARK | Unverified | = | = |
| 20-09-417-042-0000 | 5312 S WELLS ST | Owned by City | - | RS-3 | 3 FULLER PARK | Unverified | = | = |
| 20-09-417-055-0000 20-10-311-035-0000 | 5352 S WELLS ST 5355 S INDIANA AVE | Owned by City Owned by City | - | RS-3 RM-5 | 3 FULLER PARK 3 WASHINGTON PARK | Unverified Unverified | - | - |
| 20-10-311-035-0000 | 5115 S WABASH AVE | Owned by City | _ | RT-4 | 3 WASHINGTON PARK 3 WASHINGTON PARK | Unverified | - | - |
| 20-09-422-089-0000 | 5419 S FEDERAL ST | Owned by City | - | RS-3 | 3 WASHINGTON PARK | Unverified | - | - |
| 20-10-302-034-0000 | 5168 S INDIANA AVE | Owned by City | - | RM-5 | 3 WASHINGTON PARK | Unverified | - | - |
| 20-10-303-018-0000 | 5232 S INDIANA AVE | Owned by City | - | RM-5 | 3 WASHINGTON PARK | Unverified | - | - |
| 20-10-315-001-0000 20-10-304-014-0000 | 5401 S PRAIRIE AVE 5118 S PRAIRIE AVE | Owned by City Owned by City | - | RS-3 B3-3 | 3 WASHINGTON PARK 3 WASHINGTON PARK | Unverified Unverified | - | - |
| 20-10-304-029-0000 | 5229 S INDIANA AVE | Owned by City | - | RM-5 | 3 WASHINGTON PARK | Unverified | - | - |
| 20-10-304-040-0000 | 5214 S PRAIRIE AVE | Owned by City | - | RM-5 | 3 WASHINGTON PARK | Unverified | - | - |
| 20-10-305-023-0000 | 5156 S CALUMET AVE | Owned by City | - | RM-5 | 3 WASHINGTON PARK | Unverified | - | - |
| 20-10-312-023-0000 20-03-322-008-0000 | 5330 S CALUMET AVE | Owned by City | - | RM-5 | 3 WASHINGTON PARK | Verified | 2/3/1975 | - |
| 20-03-322-013-0000 | 4625 S PRAIRIE AVE 4641 S PRAIRIE AVE | Owned by City Owned by City | - | RM-5 RM-5 | 3 GRAND BOULEVARD 3 GRAND BOULEVARD | Unverified Unverified | - | - |
| 20-09-202-034-0000 | 4803 S PRINCETON AVE | Owned by City | - | RS-3 | 3 FULLER PARK | Unverified | - | - |
| 20-03-422-016-0000 | 416 E 47TH ST | Owned by City | - | B3-3 | 3 GRAND BOULEVARD | Unverified | ē | = |
| 20-10-302-026-0000 | 5144 S INDIANA AVE | Owned by City | - | RM-5 | 3 WASHINGTON PARK | Verified | 8/30/2000 | |
| 20-04-205-002-0000 | 3942 S FEDERAL ST | Owned by City | - | PD 1143 | 3 GRAND BOULEVARD | Verified Verified | 1/12/1995 | |
| 20-04-417-023-0000 20-09-219-050-0000 | 4446 S WENTWORTH AVE 234 W 51ST ST | Owned by City Owned by City | - | B3-1 B1-1 | 3 FULLER PARK 3 FULLER PARK | Verified Verified | 4/13/1998 2/5/2000 | |
| 20-09-219-038-0000 | 5036 S WELLS ST | Owned by City | - | B1-1 | 3 FULLER PARK | Verified | 8/21/1974 | |
| 20-10-122-010-0000 | 5002 S CALUMET AVE | Owned by City | - | RM-5 | 3 GRAND BOULEVARD | Verified | 4/23/1990 | |
| 20-09-218-006-0000 | 5013 S SHIELDS AVE | Owned by City | - | RS-3 | 3 FULLER PARK | Verified | 1/5/1999 | |
| 20-03-423-022-0000 | 541 E 46TH ST | Owned by City | - | RT-4 | 3 GRAND BOULEVARD | Verified Verified | 2/3/1975 | |
| 20-04-414-011-0000 20-10-222-004-0000 | 4430 S SHIELDS AVE 419 E 50TH ST | Owned by City Owned by City | - | RS-3 RM-5 | 3 FULLER PARK 3 GRAND BOULEVARD | Verified Unverified | 10/14/1998 | - |
| 20-03-421-029-0000 | 436 E 46TH PL | Owned by City | - | RM-5 | 3 GRAND BOULEVARD | Partially Verified | - | - |
| 20-03-501-013-6001 | 201 E 40TH ST | Owned by City | - | RM-5 | 3 GRAND BOULEVARD | Verified | 9/3/1986 | - |
| 20-16-202-085-0000 | 5648 S WELLS ST | Owned by City | - | RS-3 | 3 ENGLEWOOD | Unverified | ÷ | = |
| 20-16-204-015-0000 20-16-204-053-0000 | 5613 S WENTWORTH AVE 5628 S LA SALLE ST | Owned by City Owned by City | - | B3-1 RS-3 | 3 ENGLEWOOD 3 ENGLEWOOD | Unverified Unverified | = | - |
| 20-16-204-053-0000 | 5527 S LAFAYETTE AVE | Owned by City | - | RS-3 | 3 WASHINGTON PARK | Unverified | - | - |
| | · · · · · · · · · · · · · · · · · · · | | | | | | | |

| 20-16-207-040-0000 | 5657 S LAFAYETTE AVE | Owned by City - | RS-3 | 3 WASHINGTON PARK | Unverified | - |
|--------------------------------------------------------------------------------------------------------------------------------------------------------------------------------------------------------------------------------------------------------------------------------------------------------------------------------------------------------------------------------------------------------------------------------------------------------------------------------------------------------------------------------------------------------------------------------------------------------------------------------------------------------------------------------------------------------------------------------------------------------------------------------------------------------------------------------------------------------------------------------------------------------------------------------------------------------------------------------------------------------------------------------------------------------------------------------------------------------------------------------------------------------------------------------------------------------------------------------------------------------------------------------------------------------------------------------------------------------------------------------------------------------------------------------------------------------------------------------------------------------------------------------------------------------------------------------------------------------------------------------------------------------------------------------------------------------------------------------------------------------------------------------------------------------------------------------------------------------------------------------------------------------------------------------------------------------------------------------------------------------------------------------------------------------------------------------------------------------------------------------|--------------------------------------------------------------------------------------------------------------------------------------------------------------------------------------------------------------------------------------------------------------------------------------------------------------------------------------------------------------------------------------------------------------------------------------------------------------------------------------------------------------------------------------------------------------------------------------------------------------------------------------------------------------------------------------------------------------------------------------------------------------------------------------------------------------------------------------------------------------------------------------------------------------------------------------------------------------------------------------------------------------------------------------------------------------------------------------------------------------------------------------------------------------------------------------------------------------------------------------------------------------------------------------------------------------------------------------------------------------------------------------------------------------------------------------------------------------------------------------------------------------------------------------------------------------------------------------------------------------------------------------------------------------------------------------------------------------------------------------------------------------------------------------------------------------------------------------------------------------------------------------------------------------------------------------------------------------------------|--------------------------------------------------------------------------------------------------------------------------------------------------------------------------------------------------------------------------------------------------------------------------------------------------------------------------------------------------------------------------------------------------------------------------------------------------------------------------------------------------------------------------------------------------------------------------------------------------------------------------------------------------------------------------------------------------------------------------------------------------------------------------------------------------------------------------------------------------------------------------------------------------------------------------------------------------------------------------------------------------------------------------------------------------------------------------------------------------------------------------------------------------------------------------------------------------------------------------------------------------------------------------------------------------------------------------------------------------------------------------------------------------------------------------------------------------------------------------------------------------------------------------------------------------------------------------------------------------------------------------------------------------------------------------------------------------------------------------------------------------------------------------------------------------------------------------------------------------------------------------------------------------------------------------------------------------------------------------------------------------------------------------------------------------------------------------------------------------------------------------------|------------------------------------------------------------------------------------------------------------------------------------------------------------------------------------------------------------------------------------------------------|--------------------------------------------------------------------------------------------------------------------------------------------------------------------------------------------------------------------------------------------------------------------------------------------------------------------------------------------------------------------------------------------------------------------------------------------------------------------------------------------------------------------------------------------------------------------------------------------------------------------------------------------------------------------------------------------------------------------------------------------------------------------------------------------------------------------------------------------------------------------------------------------------------------------------------------------------------------------------------------------------------------------------------------------------------------------------------------------------------------------------------------------------------------------------------------------------------------------------------------------------------------------------------------------------------------------------------------------------------------------------------------------------------------------------------------------------------------------------------------------------------------------------------------------------------------------------------------------------------------------------------------------------------------------------------------------------------------------------------------------------------------------------------------------------------------------------------------------------------------------------------------------------------------------------------------------------------------------------------------------------------------------------------------------------------------------------------------------------------------------------------|----------------------------------------------------------------------------------------------------------------------------------------------------------------------------------------------------------------------------------------------------------------------------------------------------------------------------------------------------------------------------------------------------------------------------------------------------------------------------------------------------------------------------------------------------------------------------------------------------------------------------------------------------------------------------------------------------------------------------------------------------------------------------------------------------------------------------------------------------------------------------------------------------------------------------------------------------------------------------------------------------------------------------------------------------------------------------------------------------------------------------------------------------------------------------------------------------------------------------------------------------------------------------------------------------------------------------------------------------------------------------------------------------------------------------------------------------------------------------------------------------------------------------------------------------------------------------------------------------------------------------------------------------------------------------------------------------------------------------------------------------------------------------------------------------------------------------------------------------------------------------------------------------------------------------------------------------------------------------------------------------------------------------------------------------------------------------------------------------------------------------------------------------------------------------------------------------------------------------------------------------------------------------------------------------------------------------------------------------------------------------------------------------------------------------------------------------------------------------------|---------------------------|
| 20-03-103-038-0000 20-03-109-001-0000 | 3929 S INDIANA AVE 4005 S INDIANA AVE | Owned by City - Owned by City - | RM-5 RM-5 | 3 GRAND BOULEVARD 3 GRAND BOULEVARD | Unverified Unverified | - |
| 20-03-103-001-0000 | 433 E 42ND PL | Owned by City - | RM-5 | 3 GRAND BOULEVARD | Unverified | |
| 20-03-222-017-0000 | 437 E 42ND PL | Owned by City - | RM-5 | 3 GRAND BOULEVARD | Unverified | _ |
| 20-03-222-031-0000 | 4236 S VINCENNES AVE | Owned by City - | RM-5 | 3 GRAND BOULEVARD | Unverified | _ |
| 17-34-306-017-0000 | 19 E 36TH PL | Owned by City - | RM-5 | 3 DOUGLAS | Unverified | |
| 17-34-306-018-0000 | 21 E 36TH PL | Owned by City - | RM-5 | 3 DOUGLAS | Unverified | |
| 20-03-401-045-0000 | 4356 S FORRESTVILLE AVE | Owned by City - | RT-4 | 3 GRAND BOULEVARD | Unverified | |
| 20-09-201-015-0000 | 4723 S SHIELDS AVE | Owned by City - | RS-3 | 3 FULLER PARK | Unverified | |
| 20-09-201-051-0000 | 4742 S PRINCETON AVE | Owned by City - | RS-3 | 3 FULLER PARK | Unverified | |
| 20-10-200-013-0000 | 449 E 47TH ST | Owned by City - | B1-5 | 3 GRAND BOULEVARD | Unverified | - |
| 20-10-201-002-0000 | 4713 S VINCENNES AVE | Owned by City - | RM-5 | 3 GRAND BOULEVARD | Unverified | - |
| 20-10-202-010-0000 | 4741 S FORRESTVILLE AVE | Owned by City - | RM-5 | 3 GRAND BOULEVARD | Unverified | |
| 20-09-401-003-0000 20-09-410-015-0000 | 323 W 51ST PL 5235 S PRINCETON AVE | Owned by City - | RS-3 RS-3 | 3 FULLER PARK | Unverified | - |
| 20-09-416-022-0000 | 5403 S SHIELDS AVE | Owned by City - Owned by City - | RS-3 | 3 FULLER PARK 3 FULLER PARK | Unverified Unverified | - |
| 20-10-310-047-0000 | 5402 S INDIANA AVE | Owned by City - | RM-5 | 3 WASHINGTON PARK | Unverified | |
| 20-10-311-001-0000 | 201 E 53RD ST | Owned by City - | RM-5 | 3 WASHINGTON PARK | Unverified | |
| 20-09-218-003-0000 | 5007 S SHIELDS AVE | Owned by City - | RS-3 | 3 FULLER PARK | Unverified | _ |
| 20-09-218-016-0000 | 5037 S SHIELDS AVE | Owned by City - | RS-3 | 3 FULLER PARK | Unverified | _ |
| 20-10-110-010-0000 | 4831 S PRAIRIE AVE | Owned by City - | RM-5 | 3 GRAND BOULEVARD | Unverified | |
| 20-10-110-023-0000 | 4832 S CALUMET AVE | Owned by City - | RM-5 | 3 GRAND BOULEVARD | Unverified | |
| 20-10-100-015-0000 | 4747 S STATE ST | Owned by City - | B3-2 | 3 GRAND BOULEVARD | Unverified | |
| 20-10-302-037-0000 | 5168 S INDIANA AVE | Owned by City - | RM-5 | 3 WASHINGTON PARK | Unverified | |
| 20-10-302-039-0000 | 5111 S MICHIGAN AVE | Owned by City - | B3-3 | 3 WASHINGTON PARK | Unverified | |
| 20-10-303-014-0000 | 5222 S INDIANA AVE | Owned by City - | RM-5 | 3 WASHINGTON PARK | Unverified | - |
| 20-10-304-031-0000 | 5241 S INDIANA AVE | Owned by City - | RM-5 | 3 WASHINGTON PARK | Unverified | - |
| 20-10-304-039-0000 20-10-305-028-0000 | 5208 S PRAIRIE AVE | Owned by City - | RM-5 | 3 WASHINGTON PARK 3 WASHINGTON PARK | Unverified | |
| | 5231 S PRAIRIE AVE | Owned by City - | RM-5 RT-4 | 3 GRAND BOULEVARD | Unverified | |
| 20-10-119-003-0000 20-10-121-033-0000 | 5009 S WABASH AVE 5044 S PRAIRIE AVE | Owned by City - Owned by City - | C2-3 | 3 GRAND BOULEVARD | Partially Verified Verified | 10/7/1987 - |
| 20-10-121-033-0000 | 4649 S STATE ST | Owned by City - | C1-2 | 3 GRAND BOULEVARD | Unverified | 10///156/ |
| 20-03-209-057-0000 | 4010 S VINCENNES AVE | Owned by City - | RT-4 | 3 GRAND BOULEVARD | Unverified | |
| 20-03-122-020-0000 | 4241 S PRAIRIE AVE | Owned by City - | RM-5 | 3 GRAND BOULEVARD | Unverified | _ |
| 20-03-323-005-0000 | 4621 S CALUMET AVE | Owned by City - | RM-5 | 3 GRAND BOULEVARD | Unverified | _ |
| 20-04-205-004-0000 | 3900 S FEDERAL ST | Owned by City - | PD 1143 | 3 GRAND BOULEVARD | Verified | 7/3/1992 - |
| 20-04-222-063-0000 | 4232 S WELLS ST | Owned by City - | RS-3 | 3 FULLER PARK | Unverified | |
| 20-04-222-066-0000 | 4240 S WELLS ST | Owned by City - | RS-3 | 3 FULLER PARK | Unverified | |
| 20-16-206-074-0000 | 5622 S LAFAYETTE AVE | Owned by City - | RS-3 | 3 WASHINGTON PARK | Verified | 5/24/1990 - |
| 17-34-322-012-0000 | 3809 S WABASH AVE | Owned by City - | RM-5 | 3 DOUGLAS | Verified | 8/4/1971 - |
| 20-03-305-028-0000 | 4334 S DR MARTIN LUTHER KING JR DR | Owned by City - | RM-5 | 3 GRAND BOULEVARD | Unverified | |
| 20-03-305-033-0000 | 4346 S DR MARTIN LUTHER KING JR DR | Owned by City - | RM-5 | 3 GRAND BOULEVARD | Verified | 1/19/1994 - |
| 20-03-314-020-0000 | 4514 S INDIANA AVE | Owned by City - | RM-5 | 3 GRAND BOULEVARD | Unverified | - |
| 20-03-304-011-0000 | 4325 S PRAIRIE AVE | Owned by City - | RM-5 | 3 GRAND BOULEVARD | Unverified | |
| 17-34-310-092-0000 | 3632 S GILES AVE | Owned by City - | RM-5 | 3 DOUGLAS | Verified | 12/2/1983 - |
| 17-34-313-001-0000 | 3720 S STATE ST 5020 S WELLS ST | Owned by City - Owned by City - | PD 897 | 3 DOUGLAS 3 FULLER PARK | Verified | 10/26/2007 - |
| 20-09-219-032-0000 20-03-101-009-0000 | 3921 S WABASH AVE | Owned by City - Owned by City - | B1-1 RM-6 | 3 GRAND BOULEVARD | Verified Verified | 2/5/2002 - 12/1/1986 - |
| 20-03-304-004-0000 | 4311 S PRAIRIE AVE | | | 3 GRAND BOOLLVARD | | 7/11/1979 - |
| | | | RM-5 | 3 GRAND BOLLLEVARD | | |
| | | Owned by City - Owned by City - | RM-5 RM-5 | 3 GRAND BOULEVARD 3 GRAND BOULEVARD | Verified Partially Verified | |
| 20-03-123-018-0000 | 4247 S CALUMET AVE | Owned by City - | RM-5 | 3 GRAND BOULEVARD | Partially Verified | |
| | | Owned by City - Owned by City - | | | | |
| 20-03-123-018-0000 20-03-303-019-0000 | 4247 S CALUMET AVE 4322 S PRAIRIE AVE | Owned by City - Owned by City - Owned by City - | RM-5 RM-5 | 3 GRAND BOULEVARD 3 GRAND BOULEVARD | Partially Verified Partially Verified | |
| 20-03-123-018-0000 20-03-303-019-0000 20-16-200-018-0000 | 4247 S CALUMET AVE 4322 S PRAIRIE AVE 344 W 56TH PL | Owned by City - Owned by City - Owned by City - | RM-5 RM-5 RS-3 | 3 GRAND BOULEVARD 3 GRAND BOULEVARD 3 ENGLEWOOD | Partially Verified Partially Verified Unverified | |
| 20-03-123-018-0000 20-03-303-019-0000 20-16-200-018-0000 20-16-206-054-0000 | 4247 S CALUMET AVE 4322 S PRAIRIE AVE 344 W 56TH PL 5526 S LAFAYETTE AVE | Owned by City - Owned by City - Owned by City - Owned by City - | RM-5 RM-5 RS-3 RS-3 | 3 GRAND BOULEVARD 3 GRAND BOULEVARD 3 ENGLEWOOD 3 WASHINGTON PARK | Partially Verified Partially Verified Unverified Unverified | |
| 20-03-123-018-0000 20-03-303-019-0000 20-16-200-018-0000 20-16-206-054-0000 20-04-201-017-0000 | 4247 S CALUMET AVE 4322 S PRAIRIE AVE 344 W 56TH PL 5526 S LAFAYETTE AVE 3940 S WELLS ST | Owned by City - | RM-5 RM-5 RS-3 RS-3 RT-4 | 3 GRAND BOULEVARD 3 GRAND BOULEVARD 3 ENGLEWOOD 3 WASHINGTON PARK 3 FULLER PARK | Partially Verified Partially Verified Unverified Unverified Verified | |
| 20-03-123-018-0000 20-03-303-019-0000 20-16-200-018-0000 20-16-206-054-0000 20-04-201-017-0000 20-03-104-005-0000 20-03-407-037-0000 17-34-306-022-0000 | 4247 S CALUMET AVE 4322 S PRAIRIE AVE 344 W 56TH PL 5526 S LAFAYETTE AVE 3940 S WELLS ST 307 E PERSHING RD 4436 S VINCENNES AVE 29 E 36TH PL | Owned by City - | RM-5 RM-5 RS-3 RS-3 RT-4 B3-3 RM-5 RM-5 | 3 GRAND BOULEVARD 3 GRAND BOULEVARD 3 ENGLEWOOD 3 WASHINGTON PARK 3 FULLER PARK 3 GRAND BOULEVARD 3 GRAND BOULEVARD 3 DOUGLAS | Partially Verified Partially Verified Unverified Unverified Verified Unverified Unverified Unverified Unverified | |
| 20-03-123-018-0000 20-03-303-019-0000 20-16-200-018-0000 20-16-206-054-0000 20-04-201-017-0000 20-03-104-006-0000 20-03-407-037-0000 17-34-306-022-0000 17-34-306-033-0000 | 4247 S CALUMET AVE 4322 S PRAIRIE AVE 344 W 56TH PL 5526 S LAFAYETTE AVE 3940 S WELLS ST 307 E PERSHING RD 4436 S VINCENNES AVE 29 E 36TH PL 3656 S WABASH AVE | Owned by City | RM-5 RM-5 RS-3 RS-3 RT-4 B3-3 RM-5 RM-5 | 3 GRAND BOULEVARD 3 GRAND BOULEVARD 3 ENGLEWOOD 3 WASHINGTON PARK 3 FULLER PARK 3 GRAND BOULEVARD 3 GRAND BOULEVARD 3 DOUGLAS 3 DOUGLAS | Partially Verified Partially Verified Unverified Unverified Verified Unverified Unverified Unverified Unverified | |
| 20-03-123-018-0000 20-03-303-019-0000 20-16-200-018-0000 20-16-206-054-0000 20-04-201-017-0000 20-03-104-006-0000 20-03-407-037-0000 17-34-306-022-0000 17-34-306-033-0000 17-34-306-033-0000 | 4247 S CALUMET AVE 4322 S PRAIRIE AVE 434 W 56TH PL 5526 S LAFAYETTE AVE 3940 S WELLS ST 307 E PERSHING RD 4436 S VINCENNES AVE 29 E 36TH PL 3656 S WABASH AVE 3660 S WABASH AVE | Owned by City | RM-5 RM-5 RS-3 RS-3 RT-4 B3-3 RM-5 RM-5 | 3 GRAND BOULEVARD 3 GRAND BOULEVARD 3 ENGLEWOOD 3 WASHINGTON PARK 3 FULLER PARK 3 GRAND BOULEVARD 3 GRAND BOULEVARD 3 DOUGLAS 3 DOUGLAS 3 DOUGLAS | Partially Verified Partially Verified Unverified Verified Unverified Unverified Unverified Unverified Unverified Unverified Unverified Unverified Unverified | |
| 20-03-123-018-0000 20-03-303-019-0000 20-16-200-018-0000 20-16-206-054-0000 20-04-201-017-0000 20-03-104-006-0000 20-03-407-037-0000 17-34-306-032-0000 17-34-306-035-0000 17-34-306-035-0000 17-34-306-035-0000 | 4247 S CALUMET AVE 4322 S PRAIRIE AVE 344 W 56TH PL 5526 S LAFAYETTE AVE 3940 S WELLS ST 307 E PERSHING RD 4436 S VINCENNES AVE 29 E 36TH PL 3656 S WABASH AVE 3666 S WABASH AVE | Owned by City | RM-5 RM-5 RS-3 RS-3 RT-4 B3-3 RM-5 RM-5 RM-5 | 3 GRAND BOULEVARD 3 GRAND BOULEVARD 3 ENGLEWOOD 3 WASHINGTON PARK 3 FULLER PARK 3 GRAND BOULEVARD 3 GRAND BOULEVARD 3 DOUGLAS 3 DOUGLAS 3 DOUGLAS 3 DOUGLAS | Partially Verified Partially Verified Unverified Unverified Verified Unverified Unverified Unverified Unverified Unverified Unverified Unverified Unverified Unverified | |
| 20-03-123-018-0000 20-03-03-019-0000 20-16-200-018-0000 20-16-206-054-0000 20-04-201-017-0000 20-03-104-006-0000 20-03-407-037-0000 17-34-306-032-0000 17-34-306-033-0000 17-34-306-035-0000 17-34-306-046-0000 17-34-306-046 | 4247 S CALUMET AVE 4322 S PRAIRIE AVE 344 W 56TH PL 5256 S LAFAYETTE AVE 3940 S WELLS ST 307 E PERSHING RD 4436 S VINCENNES AVE 29 E 36TH PL 3656 S WABASH AVE 3660 S WABASH AVE 3666 S WABASH AVE 10 E 37TH ST | Owned by City | RM-5 RM-5 RS-3 RS-3 RT-4 B3-3 RM-5 RM-5 RM-5 RM-5 | 3 GRAND BOULEVARD 3 GRAND BOULEVARD 3 ENGLEWOOD 3 WASHINGTON PARK 3 FULLER PARK 3 GRAND BOULEVARD 3 GRAND BOULEVARD 3 DOUGLAS 3 DOUGLAS 3 DOUGLAS 3 DOUGLAS 3 DOUGLAS 3 DOUGLAS | Partially Verified Partially Verified Unverified Unverified Verified Unverified Unverified Unverified Unverified Unverified Unverified Unverified Unverified Unverified Unverified | |
| 20-03-123-018-0000 20-03-303-019-0000 20-16-200-018-0000 20-16-206-054-0000 20-04-201-017-0000 20-03-104-006-0000 20-03-407-037-0000 17-34-306-022-0000 17-34-306-033-0000 17-34-306-035-0000 17-34-306-045-0000 17-34-306-045-0000 17-34-309-044-0000 | 4247 S CALUMET AVE 4322 S PRAIRIE AVE 4344 W 56TH PL 5526 S LAFAYETTE AVE 3940 S WELLS ST 307 E PERSHING RD 4436 S VINCENNES AVE 29 E 36TH PL 3656 S WABASH AVE 3660 S WABASH AVE 3660 S WABASH AVE 10 E 37TH ST 3651 S INDIANA AVE | Owned by City | RM-5 RM-5 RS-3 RS-3 RT-4 B3-3 RM-5 RM-5 RM-5 RM-5 RM-5 | 3 GRAND BOULEVARD 3 GRAND BOULEVARD 3 GRAND BOULEVARD 3 WASHINGTON PARK 3 FULLER PARK 3 GRAND BOULEVARD 3 GRAND BOULEVARD 3 DOUGLAS | Partially Verified Partially Verified Unverified Unverified Verified Unverified | |
| 20-03-123-018-0000 20-03-303-019-0000 20-16-200-018-0000 20-16-206-054-0000 20-04-201-017-0000 20-03-407-037-0000 17-34-306-022-0000 17-34-306-033-0000 17-34-306-035-0000 17-34-306-039-0000 17-34-306-046-0000 17-34-306-046-0000 20-04-403-005-0000 | 4247 S CALUMET AVE 4322 S PRAIRIE AVE 344 W 56Th PL 5526 S LAFAYETTE AVE 3940 S WELLS ST 307 E PERSHING RD 4436 S VINCENNES AVE 29 E 36TH PL 3656 S WABASH AVE 3660 S WABASH AVE 3666 S WABASH AVE 10 E 37TH ST 3651 S INDIANA AVE 215 W 43RD ST | Owned by City | RM-5 RM-5 RS-3 RS-3 RT-4 B3-3 RM-5 RM-5 RM-5 RM-5 C2-3 RM-5 C2-3 RM-5 B3-1 | 3 GRAND BOULEVARD 3 GRAND BOULEVARD 3 ENGLEWOOD 3 WASHINGTON PARK 3 FULLER PARK 3 GRAND BOULEVARD 3 GRAND BOULEVARD 3 DOUGLAS | Partially Verified Partially Verified Unverified Unverified Verified Unverified Unverified Unverified Unverified Unverified Unverified Unverified Unverified Unverified Unverified | |
| 20-03-123-018-0000 20-03-03-019-0000 20-16-200-018-0000 20-16-206-054-0000 20-04-201-017-0000 20-03-104-006-0000 20-03-407-037-0000 17-34-306-032-0000 17-34-306-035-0000 17-34-306-035-0000 17-34-306-046-0000 17-34-306-046-0000 20-04-403-005-0000 20-04-403-005-0000 | 4247 S CALUMET AVE 4322 S PRAIRIE AVE 344 W 56TH PI 5526 S LAFAYETTE AVE 3940 S WELLS ST 307 E PERSHING RD 4436 S VINCENNES AVE 29 E 36TH PL 3656 S WABASH AVE 3660 S WABASH AVE 3660 S WABASH AVE 10 E 37TH ST 3651 S INDIANA AVE 215 W 43RD ST 4319 S WELLS ST | Owned by City | RM-5 RM-5 RS-3 RS-3 RT-4 B3-3 RM-5 RM-5 RM-5 RM-5 RM-5 | 3 GRAND BOULEVARD 3 GRAND BOULEVARD 3 ENGLEWOOD 3 WASHINGTON PARK 3 FULLER PARK 3 GRAND BOULEVARD 3 GRAND BOULEVARD 3 DOUGLAS 3 TULLER PARK 3 FULLER PARK | Partially Verified Partially Verified Unverified Unverified Verified Unverified Unverified Unverified Unverified Unverified Unverified Unverified Unverified Unverified Unverified Unverified Unverified Unverified Unverified Unverified Unverified Unverified Unverified Unverified Unverified Unverified Unverified Unverified Unverified Unverified Unverified Unverified Unverified Unverified Unverified Unverified Unverified Unverified Unverified Unverified Unverified Unverified Unverified Unverified Unverified Unverified Unverified Unverified Unverified Unverified Unverified Unverified Unverified Unverified Unverified Unverified Unverified Unverified Unverified Unverified Unverified Unverified Unverified Unverified Unverified Unverified Unverified Unverified Unverified Unverified Unverified Unverified Unverified Unverified Unverified Unverified Unverified Unverified Unverified Unverified Unverified Unverified Unverified Unverified Unverified Unverified Unverified Unverified Unverified Unverified Unverified Unverified Unverified Unverified Unverified Unverified Unverified Unverified Unverified Unverified Unverified Unverified Unverified Unverified Unverified Unverified Unverified Unverified Unverified Unverified Unverified Unverified Unverified Unverified Unverified Unverified Unverified Unverified Unverified Unverified Unverified Unverified Unverified Unverified Unverified Unverified Unverified Unverified Unverified Unverified Unverified Unverified Unverified Unverified Unverified Unverified Unverified Unverified Unverified Unverified Unverified Unverified Unverified Unverified Unverified Unverified Unverified Unverified Unverified Unverified Unverified Unverified Unverified Unverified Unverified Unverified Unverified Unverified Unverified Unverified Unverified Unverified Unverified Unverified Unverified Unverified Unverified Unverified Unverified Unve | |
| 20-03-123-018-0000 20-03-303-019-0000 20-16-200-018-0000 20-16-206-054-0000 20-04-201-017-0000 20-03-104-006-0000 20-03-407-037-0000 17-34-306-032-0000 17-34-306-035-0000 17-34-306-046-0000 17-34-306-039-0000 17-34-309-040-0000 20-04-403-005-00000 20-04-403-008-0000 20-04-403-008-0000 | 4247 S CALUMET AVE 4322 S PRAIRIE AVE 4344 W 56TH PL 5526 S LAFAYETTE AVE 3940 S WELLS ST 307 E PERSHING RD 4436 S VINCENNES AVE 29 E 36TH PL 3666 S WABASH AVE 3660 S WABASH AVE 10 E 37TH ST 3651 S INDIANA AVE 215 W 43RD ST 4319 S WELLS ST 542 E 44TH PL | Owned by City | RM-5 RM-5 RS-3 RS-3 RT-4 B3-3 RM-5 RM-5 RM-5 RM-5 RM-5 RM-5 RM-5 RM-5 | 3 GRAND BOULEVARD 3 GRAND BOULEVARD 3 GRAND BOULEVARD 3 WASHINGTON PARK 3 FULLER PARK 3 GRAND BOULEVARD 3 GRAND BOULEVARD 3 DOUGLAS 3 FULLER PARK 3 FULLER PARK 3 GRAND BOULEVARD | Partially Verified Partially Verified Unverified Partially Verified Partially Verified | |
| 20-03-123-018-0000 20-03-03-019-0000 20-16-200-018-0000 20-16-206-054-0000 20-04-201-017-0000 20-03-104-006-0000 20-03-407-037-0000 17-34-306-032-0000 17-34-306-035-0000 17-34-306-035-0000 17-34-306-046-0000 17-34-306-046-0000 20-04-403-005-0000 20-04-403-005-0000 | 4247 S CALUMET AVE 4322 S PRAIRIE AVE 344 W 56TH PI 5526 S LAFAYETTE AVE 3940 S WELLS ST 307 E PERSHING RD 4436 S VINCENNES AVE 29 E 36TH PL 3656 S WABASH AVE 3660 S WABASH AVE 3660 S WABASH AVE 10 E 37TH ST 3651 S INDIANA AVE 215 W 43RD ST 4319 S WELLS ST | Owned by City | RM-5 RM-5 RS-3 RS-3 RT-4 B3-3 RM-5 RM-5 RM-5 RM-5 RM-5 RM-5 RM-5 B3-1 RS-3 | 3 GRAND BOULEVARD 3 GRAND BOULEVARD 3 ENGLEWOOD 3 WASHINGTON PARK 3 FULLER PARK 3 GRAND BOULEVARD 3 GRAND BOULEVARD 3 DOUGLAS 3 TULLER PARK 3 FULLER PARK | Partially Verified Partially Verified Unverified Unverified Verified Unverified Unverified Unverified Unverified Unverified Unverified Unverified Unverified Unverified Unverified Unverified Unverified Unverified Unverified Unverified Unverified Unverified Unverified Unverified Unverified Unverified Unverified Unverified Unverified Unverified Unverified Unverified Unverified Unverified Unverified Unverified Unverified Unverified Unverified Unverified Unverified Unverified Unverified Unverified Unverified Unverified Unverified Unverified Unverified Unverified Unverified Unverified Unverified Unverified Unverified Unverified Unverified Unverified Unverified Unverified Unverified Unverified Unverified Unverified Unverified Unverified Unverified Unverified Unverified Unverified Unverified Unverified Unverified Unverified Unverified Unverified Unverified Unverified Unverified Unverified Unverified Unverified Unverified Unverified Unverified Unverified Unverified Unverified Unverified Unverified Unverified Unverified Unverified Unverified Unverified Unverified Unverified Unverified Unverified Unverified Unverified Unverified Unverified Unverified Unverified Unverified Unverified Unverified Unverified Unverified Unverified Unverified Unverified Unverified Unverified Unverified Unverified Unverified Unverified Unverified Unverified Unverified Unverified Unverified Unverified Unverified Unverified Unverified Unverified Unverified Unverified Unverified Unverified Unverified Unverified Unverified Unverified Unverified Unverified Unverified Unverified Unverified Unverified Unverified Unverified Unverified Unverified Unverified Unverified Unverified Unverified Unverified Unverified Unverified Unverified Unverified Unverified Unverified Unverified Unverified Unverified Unverified Unverified Unverified Unverified Unverified Unverified Unverified Unverified Unve | |
| 20-03-123-018-0000 20-03-303-019-0000 20-16-200-018-0000 20-16-206-054-0000 20-04-201-017-0000 20-03-407-037-0000 17-34-306-022-0000 17-34-306-035-0000 17-34-306-035-0000 17-34-306-039-0000 17-34-306-04000 17-34-306-04000 20-04-403-005-0000 20-04-403-005-0000 20-04-403-005-0000 20-03-408-027-0000 20-03-208-027-0000 | 4247 S CALUMET AVE 4322 S PRAIRIE AVE 4344 W 56TH PL 5526 S LAFAYETTE AVE 3940 S WELLS ST 307 E PERSHING RD 4436 S VINCENNES AVE 29 E 36TH PL 3656 S WABASH AVE 3666 S WABASH AVE 3666 S WABASH AVE 10 E 37TH ST 3651 S INDIANA AVE 215 W 43RD ST 4319 S WELLS ST 542 E 44TH PL 4734 S PRINCETON AVE | Owned by City | RM-5 RM-5 RS-3 RS-3 RT-4 B3-3 RM-5 RM-5 RM-5 RM-5 C2-3 RM-5 C2-3 RM-5 B3-1 RS-3 | 3 GRAND BOULEVARD 3 GRAND BOULEVARD 3 ENGLEWOOD 3 WASHINGTON PARK 3 FULLER PARK 3 GRAND BOULEVARD 3 GRAND BOULEVARD 3 DOUGLAS 3 FULLER PARK 3 FULLER PARK 3 GRAND BOULEVARD 3 FULLER PARK | Partially Verified Partially Verified Unverified | |
| 20-03-123-018-0000 20-03-03-019-0000 20-16-206-054-0000 20-16-206-054-0000 20-04-201-017-0000 20-03-104-006-0000 20-03-407-037-0000 17-34-306-032-0000 17-34-306-033-0000 17-34-306-039-0000 17-34-306-039-0000 17-34-306-039-0000 17-34-309-0000 20-04-403-005-0000 20-04-403-005-0000 20-04-403-005-0000 20-01-121-018-0000 20-10-121-018-0000 20-10-121-018-0000 20-10-121-018-0000 | 4247 S CALUMET AVE 4322 S PRAIRIE AVE 344 W 56TH PL 5526 S LAFAYETTE AVE 3940 S WELLS ST 307 E PERSHING RD 4436 S VINCENNES AVE 29 E 36TH PL 3656 S WABASH AVE 3660 S WABASH AVE 3660 S WABASH AVE 10 E 37TH ST 3651 S INDIANA AVE 215 W 43RD ST 4319 S WELLS ST 542 E 44TH PL 4734 S PRINCETON AVE 209 E 50TH ST 5037 S INDIANA AVE 5131 S CALUMET AVE | Owned by City | RM-5 RM-5 RS-3 RS-3 RT-4 B3-3 RM-5 RM-5 RM-5 RM-5 C2-3 RM-5 C2-3 RM-5 B3-1 RS-3 RT-4 RS-3 RM-5 | 3 GRAND BOULEVARD 3 GRAND BOULEVARD 3 ENGLEWOOD 3 WASHINGTON PARK 3 FULLER PARK 3 GRAND BOULEVARD 3 GRAND BOULEVARD 3 DOUGLAS 3 FULLER PARK 3 FULLER PARK 3 GRAND BOULEVARD 3 FULLER PARK 3 GRAND BOULEVARD 3 WASHINGTON PARK | Partially Verified Partially Verified Unverified Unverified Unverified Unverified Unverified Unverified Unverified Unverified Unverified Unverified Unverified Unverified Unverified Unverified Unverified Unverified Unverified Unverified Unverified Unverified Unverified Unverified Unverified Unverified Unverified Unverified Unverified Unverified Unverified Unverified Unverified Unverified Unverified Unverified Unverified Unverified Unverified Unverified Unverified Unverified Unverified Unverified Unverified Unverified Unverified Unverified Unverified Unverified Unverified Unverified Unverified Unverified Unverified Unverified Unverified Unverified Unverified Unverified Unverified Unverified Unverified Unverified Unverified Unverified Unverified Unverified Unverified Unverified Unverified Unverified Unverified Unverified Unverified Unverified Unverified Unverified Unverified Unverified Unverified Unverified Unverified Unverified Unverified Unverified Unverified Unverified Unverified Unverified Unverified Unverified Unverified Unverified Unverified Unverified Unverified Unverified Unverified Unverified Unverified Unverified Unverified Unverified Unverified Unverified Unverified Unverified Unverified Unverified Unverified Unverified Unverified Unverified Unverified Unverified Unverified Unverified Unverified Unverified Unverified Unverified Unverified Unverified Unverified Unverified Unverified Unverified Unverified Unverified Unverified Unverified Unverified Unverified Unverified Unverified Unverified Unverified Unverified Unverified Unverified Unverified Unverified Unverified Unverified Unverified Unverified Unverified Unverified Unverified Unverified Unverified Unverified Unverified Unverified Unverified Unverified Unverified Unverified Unverified Unverified Unverified Unverified Unverified Unverified Unverified Unverified Unverified Unverified Un | |
| 20-03-123-018-0000 20-03-03-019-0000 20-16-200-018-0000 20-16-206-054-0000 20-04-201-017-0000 20-03-104-00-60000 20-03-407-037-0000 17-34-306-032-0000 17-34-306-033-0000 17-34-306-035-0000 17-34-306-046-0000 17-34-306-046-0000 17-34-306-046-0000 20-04-403-005-0000 20-04-403-005-0000 20-04-403-005-0000 20-01-121-018-0000 20-10-121-018-0000 20-10-121-018-0000 20-10-306-007-0000 20-10-306-007-0000 20-10-306-007-0000 | 4247 S CALUMET AVE 4322 S PRAIRIE AVE 344 W 56TH PI 5526 S LAFAYETTE AVE 3940 S WELLS ST 307 E PERSHING RD 4436 S VINCENNES AVE 29 E 36TH PL 3666 S WABASH AVE 3660 S WABASH AVE 10 E 37TH ST 3651 S INDIANA AVE 215 W 43RD ST 4319 S WELLS ST 542 E 44TH PL 4734 S PRINCETON AVE 209 E 50TH ST 5037 S INDIANA AVE 5131 S CALUMET AVE 5213 S CALUMET AVE | Owned by City | RM-5 RM-5 RS-3 RS-3 RT-4 B3-3 RM-5 RM-5 RM-5 RM-5 RM-5 RM-5 RM-5 B3-1 RS-3 RT-4 RS-3 RT-4 RS-3 RM-5 B3-3 RM-5 B3-3 RM-5 | 3 GRAND BOULEVARD 3 GRAND BOULEVARD 3 ENGLEWOOD 3 WASHINGTON PARK 3 FULLER PARK 3 GRAND BOULEVARD 3 GRAND BOULEVARD 3 DOUGLAS 3 FULLER PARK 3 FULLER PARK 3 GRAND BOULEVARD 3 WASHINGTON PARK | Partially Verified Partially Verified Unverified | |
| 20-03-123-018-0000 20-03-303-019-0000 20-16-200-018-0000 20-16-206-054-0000 20-04-201-017-0000 20-03-104-006-0000 20-03-407-037-0000 17-34-306-032-0000 17-34-306-035-0000 17-34-306-035-0000 17-34-306-035-0000 17-34-306-035-0000 20-04-403-005-0000 20-04-403-005-0000 20-04-403-005-0000 20-04-010-05-0000 20-10-101-05-0000 20-10-101-05-0000 20-10-101-05-0000 20-10-306-007-0000 20-10-306-007-0000 20-10-307-0013-0000 | 4247 S CALUMET AVE 4322 S PRAIRIE AVE 4322 S PRAIRIE AVE 3344 W 56TH PL 5526 S LAFAYETTE AVE 3940 S WELLS ST 307 E PERSHING RD 4436 S VINCENNES AVE 29 E 36TH PL 3666 S WABASH AVE 3666 S WABASH AVE 3666 S WABASH AVE 10 E 37TH ST 3651 S INDIANA AVE 215 W 43RD ST 4319 S WELLS ST 542 E 44TH PL 4734 S PRINCETON AVE 209 E 30TH ST 5037 S INDIANA AVE 5131 S CALUMET AVE 5213 S CALUMET AVE 5213 S CALUMET AVE 5213 S CALUMET AVE | Owned by City | RM-5 RM-5 RS-3 RS-3 RT-4 B3-3 RM-5 RM-5 RM-5 RM-5 RM-5 RM-5 RM-5 B3-1 RS-3 RT-4 RS-3 RT-4 RS-3 RM-5 B3-1 RS-3 RM-5 | 3 GRAND BOULEVARD 3 GRAND BOULEVARD 3 GRAND BOULEVARD 3 WASHINGTON PARK 3 FULLER PARK 3 GRAND BOULEVARD 3 GRAND BOULEVARD 3 DOUGLAS 3 FULLER PARK 3 GRAND BOULEVARD 3 WASHINGTON PARK 3 WASHINGTON PARK | Partially Verified Partially Verified Unverified | |
| 20-03-123-018-0000 20-03-03-019-0000 20-16-206-054-0000 20-16-206-054-0000 20-04-201-017-0000 20-03-104-006-0000 20-03-407-037-0000 17-34-306-032-0000 17-34-306-033-0000 17-34-306-033-0000 17-34-306-039-0000 17-34-309-0000 17-34-309-0000 17-34-309-0000 17-34-309-0000 20-04-403-005-0000 20-04-403-005-0000 20-03-408-027-00000 20-10-121-018-0000 20-10-121-018-0000 20-10-306-027-00000 20-10-306-027-00000 20-10-306-027-00000 20-10-307-013-00000 20-10-107-013-00000 20-10-107-013-00000 | 4247 S CALUMET AVE 4322 S PRAIRIE AVE 344 W 56TH PL 526 S LAFAYETTE AVE 3940 S WELLS ST 307 E PERSHING RD 4436 S VINCENNES AVE 29 E 36TH PL 3656 S WABASH AVE 3666 S WABASH AVE 3666 S WABASH AVE 10 E 37TH ST 3651 S INDIANA AVE 215 W 43RD ST 4319 S WELLS ST 542 E 44TH PL 4734 S PRINCETON AVE 209 E 30TH ST 5037 S INDIANA AVE 5131 S CALUMET AVE 5213 S CALUMET AVE 5213 S CALUMET AVE 5245 S STATE ST 4711 S CALUMET AVE | Owned by City | RM-5 RM-5 RS-3 RS-3 RT-4 B3-3 RM-5 RM-5 RM-5 C2-3 RM-5 RM-5 RM-5 B3-1 RS-3 RT-4 RS-3 RM-5 B3-3 RM-5 B3-3 RM-5 B3-3 | 3 GRAND BOULEVARD 3 GRAND BOULEVARD 3 ENGLEWOOD 3 WASHINGTON PARK 3 FULLER PARK 3 GRAND BOULEVARD 3 GRAND BOULEVARD 3 DOUGLAS 3 GRAND BOULEVARD 3 GRAND BOULEVARD 3 GRAND BOULEVARD 3 WASHINGTON PARK | Partially Verified Partially Verified Unverified | |
| 20-03-123-018-0000 20-03-03-019-0000 20-16-206-054-0000 20-16-206-054-0000 20-04-201-017-0000 20-03-104-00-60000 20-03-407-037-0000 17-34-306-032-0000 17-34-306-033-0000 17-34-306-035-0000 17-34-306-046-0000 17-34-306-046-0000 17-34-306-046-0000 17-34-306-046-0000 17-34-306-046-0000 17-34-306-046-0000 17-34-306-046-0000 17-34-306-046-0000 17-34-306-046-0000 17-34-309-04000 17-34-309-04000 17-34-309-04000 17-34-309-04000 17-34-309-04000 17-34-309-04000 17-34-309-04000 17-34-309-04000 17-34-309-04000 17-34-309-04000 17-34-309-04000 17-34-309-04000 17-34-309-04000 17-34-309-04000 17-34-309-04000 17-34-309-04000 17-34-309-04000 17-34-309-04000 17-34-309-04000 17-34-309-04000 17-34-309-04000 17-34-309-04000 17-34-309-04000 17-34-309-04000 17-34-309-04000 17-34-309-04000 17-34-309-04000 17-34-309-04000 17-34-309-04000 17-34-309-04000 17-34-309-04000 17-34-309-04000 17-34-309-04000 17-34-309-04000 17-34-309-04000 17-34-309-04000 17-34-309-04000 17-34-309-04000 17-34-309-04000 17-34-309-04000 17-34-309-04000 17-34-309-04000 17-34-309-04000 17-34-309-04000 17-34-309-04000 17-34-309-04000 17-34-309-04000 17-34-309-04000 17-34-309-04000 17-34-309-04000 17-34-309-04000 17-34-309-04000 17-34-309-04000 17-34-309-04000 17-34-309-04000 17-34-309-04000 17-34-309-04000 17-34-309-04000 17-34-309-04000 17-34-309-04000 17-34-309-04000 17-34-309-04000 17-34-309-04000 17-34-309-04000 17-34-309-04000 17-34-309-04000 17-34-309-04000 17-34-309-04000 17-34-309-04000 17-34-309-04000 17-34-309-04000 17-34-309-04000 17-34-309-04000 17-34-309-04000 17-34-309-04000 17-34-309-04000 17-34-309-04000 17-34-309-04000 17-34-309-04000 17-34-309-04000 17-34-309-04000 17-34-309-04000 17-34-309-04000 17-34-309-04000 17-34-309-04000 17-34-309-04000 17-34-309-040000 17-34-309-040000 17-34-309-04000000000000000000000000000000 | 4247 S CALUMET AVE 4322 S PRAIRIE AVE 344 W 56TH PL 5526 S LAFAYETTE AVE 3940 S WELLS ST 307 E PERSHING RD 4436 S VINCENNES AVE 29 E 36TH PL 3665 S WABASH AVE 3660 S WABASH AVE 3666 S WABASH AVE 10 E 37TH ST 3651 S INDIANA AVE 215 W 43RD ST 4319 S WELLS ST 542 E 44TH PL 47734 S PRINCETON AVE 209 E 50TH ST 5037 S INDIANA AVE 5131 S CALUMET AVE 5345 S STATE ST 4711 S CALUMET AVE 5345 S STATE ST | Owned by City | RM-5 RM-5 RS-3 RS-3 RT-4 B3-3 RM-5 RM-5 RM-5 RM-5 RM-5 RM-5 B3-1 RS-3 RT-4 RS-3 RT-4 RS-3 RM-5 B3-3 RM-5 B3-3 RM-5 B3-3 RM-5 B3-3 RM-5 | 3 GRAND BOULEVARD 3 GRAND BOULEVARD 3 ENGLEWOOD 3 WASHINGTON PARK 3 FULLER PARK 3 GRAND BOULEVARD 3 GRAND BOULEVARD 3 DOUGLAS 3 FULLER PARK 3 FULLER PARK 3 GRAND BOULEVARD 3 GRAND BOULEVARD 3 GRAND BOULEVARD 3 WASHINGTON PARK 3 WASHINGTON PARK 3 WASHINGTON PARK 3 GRAND BOULEVARD 3 GRAND BOULEVARD 3 GRAND BOULEVARD 3 WASHINGTON PARK 3 WASHINGTON PARK 3 WASHINGTON PARK 3 GRAND BOULEVARD 3 GRAND BOULEVARD 3 GRAND BOULEVARD | Partially Verified Partially Verified Unverified | |
| 20-03-123-018-0000 20-03-303-019-0000 20-16-200-018-0000 20-16-206-054-0000 20-04-201-017-0000 20-03-104-006-0000 20-03-407-037-0000 17-34-306-032-0000 17-34-306-032-0000 17-34-306-035-0000 17-34-306-035-0000 17-34-306-035-0000 17-34-306-035-0000 20-04-403-005-0000 20-04-403-005-0000 20-04-403-005-0000 20-10-101-005-0000 20-10-101-05-0000 20-10-101-05-0000 20-10-101-0000 20-10-101-00000 20-10-105-002-0000 20-10-105-002-0000 20-10-105-002-0000 20-10-306-002-0000 20-10-306-002-0000 20-10-105-002-0000 20-10-309-055-00000 20-10-309-055-00000 20-10-309-055-00000 20-10-309-055-00000 | 4247 S CALUMET AVE 4322 S PRAIRIE AVE 4322 S PRAIRIE AVE 3344 W 56TH PL 5526 S LAFAYETTE AVE 3940 S WELLS ST 307 E PERSHING RD 4436 S VINCENNES AVE 29 E 36TH PL 3666 S WABASH AVE 3666 S WABASH AVE 3666 S WABASH AVE 10 E 37TH ST 3651 S INDIANA AVE 215 W 43RD ST 4319 S WELLS ST 542 E 44TH PL 4734 S PRINCETON AVE 209 E 30TH ST 5037 S INDIANA AVE 5131 S CALUMET AVE 5213 S CALUMET AVE 5345 S STATE ST 4711 S CALUMET AVE 530 W GARFIELD BLVD 5422 S MICHIGAN AVE | Owned by City | RM-5 RM-5 RS-3 RS-3 RT-4 B3-3 RM-5 RM-5 RM-5 RM-5 RM-5 RM-5 RM-5 B3-1 RS-3 RM-4 RS-3 RM-5 B3-3 RM-5 B3-3 RM-5 B3-3 RM-5 B3-3 RM-5 | 3 GRAND BOULEVARD 3 GRAND BOULEVARD 3 ENGLEWOOD 3 WASHINGTON PARK 3 FULLER PARK 3 GRAND BOULEVARD 3 GRAND BOULEVARD 3 DOUGLAS 3 GRAND BOULEVARD 3 GRAND BOULEVARD 3 GRAND BOULEVARD 3 WASHINGTON PARK | Partially Verified Partially Verified Unverified | |
| 20-03-123-018-0000 20-03-03-019-0000 20-16-206-054-0000 20-16-206-054-0000 20-04-201-017-0000 20-03-104-006-0000 20-03-407-037-0000 17-34-306-032-0000 17-34-306-033-0000 17-34-306-033-0000 17-34-306-033-0000 17-34-309-0000 17-34-309-0000 20-04-03-005-0000 20-04-03-005-0000 20-04-03-005-0000 20-01-0121-005-0000 20-10-121-015-0000 20-10-1306-022-0000 20-10-307-013-0000 20-10-105-002-0000 20-10-105-002-0000 20-10-105-002-0000 20-10-105-002-0000 20-10-105-002-0000 20-10-105-002-0000 20-10-105-002-0000 20-10-105-002-0000 20-10-105-002-0000 20-10-109-002-0000 20-10-109-005-0000 20-10-109-005-0000 20-10-109-005-0000 20-10-109-005-0000 | 4247 S CALUMET AVE 4322 S PRAIRIE AVE 344 W 56TH PL 5526 S LAFAYETTE AVE 3940 S WELLS ST 307 E PERSHING RD 4436 S VINCENNES AVE 29 E 36TH PL 3656 S WABASH AVE 3666 S WABASH AVE 3666 S WABASH AVE 10 E 37TH ST 3651 S INDIANA AVE 215 W 43RD ST 4319 S WELLS ST 542 E 44TH PL 4734 S PRINCETON AVE 209 E 50TH ST 5037 S INDIANA AVE 5131 S CALUMET AVE 5213 S CALUMET AVE 5213 S CALUMET AVE 5213 S CALUMET AVE 5214 S CALUMET AVE 530 W GARFIELD BLVD 5422 S MICHIGAN AVE 315 W 44RH PL | Owned by City | RM-5 RM-5 RS-3 RS-3 RT-4 B3-3 RM-5 RM-5 RM-5 RM-5 RM-5 RM-5 RM-5 RM-5 | 3 GRAND BOULEVARD 3 GRAND BOULEVARD 3 ENGLEWOOD 3 WASHINGTON PARK 3 FULLER PARK 3 GRAND BOULEVARD 3 GRAND BOULEVARD 3 DOUGLAS 3 FULLER PARK 3 GRAND BOULEVARD 3 GRAND BOULEVARD 3 WASHINGTON PARK 3 WASHINGTON PARK 3 WASHINGTON PARK 3 WASHINGTON PARK 3 GRAND BOULEVARD 3 FULLER PARK 3 WASHINGTON PARK 3 FULLER PARK 3 WASHINGTON PARK 3 WASHINGTON PARK 3 WASHINGTON PARK | Partially Verified Partially Verified Unverified | |
| 20-03-123-018-0000 20-03-03-019-0000 20-16-206-054-0000 20-16-206-054-0000 20-04-201-017-0000 20-03-104-006-0000 20-03-407-037-0000 17-34-306-032-0000 17-34-306-033-0000 17-34-306-035-0000 17-34-306-046-0000 17-34-306-046-0000 17-34-309-04000 20-04-03-005-0000 20-04-03-005-0000 20-03-408-027-0000 20-10-121-018-0000 20-10-121-018-0000 20-10-307-013-0000 20-10-307-013-0000 20-10-307-013-0000 20-10-309-015-01000 20-10-309-015-01000 20-09-211-005-0000 20-09-211-005-0000 20-09-211-005-0000 20-09-211-005-0000 | 4247 S CALUMET AVE 4322 S PRAIRIE AVE 4322 S PRAIRIE AVE 3344 W 56TH PL 5526 S LAFAYETTE AVE 3940 S WELLS ST 307 E PERSHING RD 4436 S VINCENNES AVE 29 E 36TH PL 3666 S WABASH AVE 3666 S WABASH AVE 3666 S WABASH AVE 10 E 37TH ST 3651 S INDIANA AVE 215 W 43RD ST 4319 S WELLS ST 542 E 44TH PL 4734 S PRINCETON AVE 209 E 30TH ST 5037 S INDIANA AVE 5131 S CALUMET AVE 5213 S CALUMET AVE 5345 S STATE ST 4711 S CALUMET AVE 530 W GARFIELD BLVD 5422 S MICHIGAN AVE | Owned by City | RM-5 RM-5 RS-3 RS-3 RT-4 B3-3 RM-5 RM-5 RM-5 RM-5 RM-5 RM-5 RM-5 B3-1 RS-3 RM-4 RS-3 RM-5 B3-3 RM-5 B3-3 RM-5 B3-3 RM-5 B3-3 RM-5 | 3 GRAND BOULEVARD 3 GRAND BOULEVARD 3 GRAND BOULEVARD 3 ENGLEWOOD 3 WASHINGTON PARK 3 FULLER PARK 3 GRAND BOULEVARD 3 DOUGLAS 3 FULLER PARK 3 GRAND BOULEVARD 3 WASHINGTON PARK 3 WASHINGTON PARK 3 WASHINGTON PARK 3 WASHINGTON PARK 3 GRAND BOULEVARD 3 FULLER PARK 3 GRAND BOULEVARD 3 FULLER PARK 3 WASHINGTON PARK 3 GRAND BOULEVARD 3 FULLER PARK 3 WASHINGTON PARK 3 GRAND BOULEVARD 3 FULLER PARK 3 FULLER PARK 3 FULLER PARK | Partially Verified Partially Verified Unverified Unveri | |
| 20-03-123-018-0000 20-03-03-019-0000 20-16-206-054-0000 20-16-206-054-0000 20-04-201-017-0000 20-03-104-006-0000 20-03-407-037-0000 17-34-306-032-0000 17-34-306-033-0000 17-34-306-033-0000 17-34-306-033-0000 17-34-309-0000 17-34-309-0000 20-04-03-005-0000 20-04-03-005-0000 20-04-03-005-0000 20-01-0121-005-0000 20-10-121-015-0000 20-10-1306-022-0000 20-10-307-013-0000 20-10-105-002-0000 20-10-105-002-0000 20-10-105-002-0000 20-10-105-002-0000 20-10-105-002-0000 20-10-105-002-0000 20-10-105-002-0000 20-10-105-002-0000 20-10-105-002-0000 20-10-109-002-0000 20-10-109-005-0000 20-10-109-005-0000 20-10-109-005-0000 20-10-109-005-0000 | 4247 S CALUMET AVE 4322 S PRAIRIE AVE 4344 W 56TH PL 5526 S LAFAYETTE AVE 3940 S WELLS ST 307 E PERSHING RD 4436 S VINCENNES AVE 29 E 36TH PL 3666 S WABASH AVE 3666 S WABASH AVE 3666 S WABASH AVE 10 E 37TH ST 3651 S INDIANA AVE 215 W 43RD ST 4319 S WELLS ST 542 E 44TH PL 4734 S PRINCETON AVE 209 E 50TH ST 5037 S INDIANA AVE 5131 S CALUMET AVE 5345 S STATE ST 4711 S CALUMET AVE 5345 S STATE ST 4711 S CALUMET AVE 530 W GARFIELD BLVD 5422 S MICHIGAN AVE 315 W 48TH PL | Owned by City | RM-5 RM-5 RS-3 RS-3 RT-4 B3-3 RM-5 RM-5 RM-5 RM-5 RM-5 RM-5 B3-1 RS-3 RT-4 RS-3 RM-5 B3-3 RM-5 B3-3 RM-5 B3-3 RM-5 RM-5 RM-5 RM-5 RM-5 RM-5 RM-5 RM-5 | 3 GRAND BOULEVARD 3 GRAND BOULEVARD 3 ENGLEWOOD 3 WASHINGTON PARK 3 FULLER PARK 3 GRAND BOULEVARD 3 GRAND BOULEVARD 3 DOUGLAS 3 FULLER PARK 3 GRAND BOULEVARD 3 GRAND BOULEVARD 3 WASHINGTON PARK 3 WASHINGTON PARK 3 WASHINGTON PARK 3 WASHINGTON PARK 3 GRAND BOULEVARD 3 FULLER PARK 3 WASHINGTON PARK 3 FULLER PARK 3 WASHINGTON PARK 3 WASHINGTON PARK 3 WASHINGTON PARK | Partially Verified Partially Verified Unverified | |
| 20-03-123-018-0000 20-03-303-019-0000 20-16-200-018-0000 20-16-206-054-0000 20-04-201-017-0000 20-03-104-006-0000 20-03-407-037-0000 17-34-306-032-0000 17-34-306-035-0000 17-34-306-035-0000 17-34-306-035-0000 17-34-306-035-0000 17-34-306-035-0000 20-03-408-035-0000 20-04-403-005-0000 20-04-403-005-0000 20-03-408-027-0000 20-10-101-005-0000 20-10-101-05-0000 20-10-101-05-0000 20-10-105-0000 20-10-105-0000 20-10-105-0000 20-10-105-0000 20-10-105-0000 20-10-309-051-0000 20-10-309-051-0000 20-10-309-951-00000 20-09-211-005-0000 20-09-211-005-0000 20-09-211-005-0000 20-09-211-005-0000 20-09-211-005-0000 20-09-211-005-0000 20-09-211-005-0000 | 4247 S CALUMET AVE 4322 S PRAIRIE AVE 4322 S PRAIRIE AVE 3344 W 56TH PL 5526 S LAFAYETTE AVE 3940 S WELLS ST 397 E PERSHING RD 4436 S VINCENNES AVE 29 E 36TH PL 3666 S WABASH AVE 3666 S WABASH AVE 3666 S WABASH AVE 16 E 37TH ST 3651 S INDIANA AVE 215 W 43RD ST 4319 S WELLS ST 542 E 44TH PL 4734 S PRINCETON AVE 209 E 30TH ST 5037 S INDIANA AVE 5131 S CALUMET AVE 5213 S CALUMET AVE 5345 S STATE ST 4711 S CALUMET AVE 530 W GARFIELD BLVD 5422 S MICHIGAN AVE 315 W 48TH PL 5111 S CHILUMET AVE 315 W 48TH PL 5011 S SHIELDS AVE 4810 S WABASH AVE | Owned by City | RM-5 RM-5 RS-3 RS-3 RS-3 RT-4 B3-3 RM-5 RM-5 RM-5 RM-5 RM-5 RM-5 B3-1 RS-3 RT-4 RS-3 RM-5 B3-3 RM-5 B3-3 RM-5 RM-5 RM-5 RM-5 RM-5 RM-5 RM-5 RM-7 RS-3 RT-4 RS-3 RM-5 RM-5 RM-5 RM-5 RM-5 RM-5 RM-5 RM-5 | 3 GRAND BOULEVARD 3 GRAND BOULEVARD 3 GRAND BOULEVARD 3 WASHINGTON PARK 3 FULLER PARK 3 GRAND BOULEVARD 3 GRAND BOULEVARD 3 DOUGLAS 3 WOLLER PARK 3 FULLER PARK 3 GRAND BOULEVARD 3 GRAND BOULEVARD 3 WASHINGTON PARK 3 WASHINGTON PARK 3 WASHINGTON PARK 3 GRAND BOULEVARD 3 FULLER PARK 3 WASHINGTON PARK 3 FULLER PARK 3 GRAND BOULEVARD | Partially Verified Partially Verified Unverified | |
| 20-03-123-018-0000 20-03-303-019-0000 20-16-200-018-0000 20-16-206-054-0000 20-04-201-017-0000 20-03-104-006-0000 20-03-407-037-0000 17-34-306-032-0000 17-34-306-032-0000 17-34-306-035-0000 17-34-306-035-0000 17-34-306-035-0000 17-34-306-035-0000 20-03-408-035-0000 20-04-403-005-0000 20-04-403-005-0000 20-03-408-027-0000 20-03-408-027-0000 20-10-10-10-05-0000 20-10-306-007-0000 20-10-307-013-0000 20-10-307-013-0000 20-10-309-015-010-0000 20-10-309-015-0000 20-10-10-05-00000 20-10-10-05-00000 20-10-10-05-00000 20-10-10-05-00000 20-10-10-05-00000 20-10-10-05-00000 20-10-10-05-00000 20-10-10-05-00000 20-10-10-05-00000 20-10-10-05-00000 20-10-10-05-00000 20-10-10-05-00000 20-10-10-05-00000 20-10-10-10-05-00000 20-10-10-05-00000 20-10-10-05-00000 20-10-10-05-00000 20-10-10-05-00000 20-10-10-05-00000 20-10-10-05-00000 20-10-10-05-00000 | 4247 S CALUMET AVE 4322 S PRAIRIE AVE 344 W 56TH PL 526 S LAFAYETTE AVE 3940 S WELLS ST 307 E PERSHING RD 4436 S VINICENNES AVE 29 E 36TH PL 3656 S WABASH AVE 3660 S WABASH AVE 3660 S WABASH AVE 10 E 37TH ST 3651 S INDIANA AVE 215 W 43RD ST 4319 S WELLS ST 542 E 44TH PL 4734 S PRINCETON AVE 209 E 30TH ST 5037 S INDIANA AVE 5131 S CALUMET AVE 5131 S CALUMET AVE 5213 S CALUMET AVE 5213 S CALUMET AVE 5360 S WABASH AVE 315 W 48TH PL 5011 S SHIELDS AVE 4810 S WABASH AVE 315 W 48TH PL 5011 S SHIELDS AVE 4810 S WABASH AVE 318 E 49TH ST 5213 S WABASH AVE 5138 S WABASH AVE | Owned by City | RM-5 RM-5 RS-3 RS-3 RS-3 RM-5 RM-5 RM-5 RM-5 RM-5 RM-5 RM-5 B3-1 RS-3 RM-5 B3-1 RS-3 RM-5 B3-1 RS-3 RM-5 RM-5 RM-5 RM-5 RM-5 RM-5 RM-7 RM-7 RM-7 RM-7 RM-7 RM-7 RM-7 RM-7 | 3 GRAND BOULEVARD 3 GRAND BOULEVARD 3 GRAND BOULEVARD 3 WASHINGTON PARK 3 FULLER PARK 3 GRAND BOULEVARD 3 GRAND BOULEVARD 3 DOUGLAS 3 WOLLER PARK 3 FULLER PARK 3 GRAND BOULEVARD 3 GRAND BOULEVARD 3 WASHINGTON PARK 3 WASHINGTON PARK 3 WASHINGTON PARK 3 FULLER PARK 3 GRAND BOULEVARD 3 WASHINGTON PARK | Partially Verified Partially Verified Unverified | |
| 20-03-123-018-0000 20-03-03-019-0000 20-16-206-054-0000 20-16-206-054-0000 20-03-104-006-0000 20-03-104-006-0000 20-03-407-037-0000 17-34-306-032-0000 17-34-306-033-0000 17-34-306-033-0000 17-34-306-035-0000 17-34-306-039-0000 17-34-306-039-0000 17-34-306-039-0000 17-34-309-044-0000 20-04-403-005-0000 20-04-403-005-0000 20-03-048-007-0000 20-10-121-018-0000 20-10-121-018-0000 20-10-307-013-0000 20-10-307-013-0000 20-10-307-013-0000 20-10-309-021-0000 20-10-309-021-0000 20-10-309-021-0000 20-10-10-0000 20-10-10-0000 20-10-10-0000 20-10-10-0000 20-10-10-0000 20-10-10-0000 20-10-10-0000 20-10-10-0000 20-10-10-0000 20-10-10-0000 20-10-10-0000 20-10-10-0000 20-10-10-0000 20-10-10-0000 20-10-10-00000 20-10-10-0000 20-10-10-00000 20-10-10-00000 20-10-10-00000 20-10-301-024-0000 20-10-301-024-0000 20-10-301-031-048-0000 20-10-301-031-048-0000 | 4247 S CALUMET AVE 4322 S PRAIRIE AVE 344 W 56TH PL 5526 S LAFAYETTE AVE 3940 S WELLS ST 307 E PERSHING RD 4436 S VINCENNES AVE 29 E 36TH PL 3665 S WABASH AVE 3666 S WABASH AVE 3666 S WABASH AVE 10 E 37TH ST 3651 S INDIANA AVE 215 W 43RD ST 4319 S WELLS ST 542 E 44TH PL 47734 S PRINCETON AVE 209 E 50TH ST 5037 S INDIANA AVE 5131 S CALUMET AVE 5345 S STATE ST 4711 S CALUMET AVE 5345 S TATE ST 4711 S CALUMET AVE 350 W GARFIELD BLVD 5422 S MICHIGAN AVE 315 W 48TH PL 5011 S SHIELDS AVE 4810 S WABASH AVE | Owned by City | RM-5 RM-5 RS-3 RS-3 RT-4 B3-3 RM-5 RM-5 RM-5 RM-5 RM-5 RM-5 B3-1 RS-3 RT-4 RS-3 RM-5 B3-3 RM-5 B3-3 RM-5 RM-5 RM-5 RM-5 RM-5 RS-3 RT-4 RS-3 RM-5 RM-5 RM-5 RM-5 RM-5 RM-5 RM-5 RM-5 | 3 GRAND BOULEVARD 3 GRAND BOULEVARD 3 ENGLEWOOD 3 WASHINGTON PARK 3 FULLER PARK 3 GRAND BOULEVARD 3 GRAND BOULEVARD 3 DOUGLAS 3 FULLER PARK 3 GRAND BOULEVARD 3 GRAND BOULEVARD 3 GRAND BOULEVARD 3 WASHINGTON PARK 3 WASHINGTON PARK 3 WASHINGTON PARK 3 GRAND BOULEVARD 3 FULLER PARK 3 GRAND BOULEVARD 3 FULLER PARK 3 FULLER PARK 3 FULLER PARK 3 FULLER PARK 3 GRAND BOULEVARD 3 WASHINGTON PARK 3 WASHINGTON PARK 3 WASHINGTON PARK 3 WASHINGTON PARK | Partially Verified Partially Verified Unverified | |
| 20-03-123-018-0000 20-03-03-019-0000 20-16-206-054-0000 20-16-206-054-0000 20-04-201-017-0000 20-03-104-006-0000 20-03-407-037-0000 17-34-306-032-0000 17-34-306-033-0000 17-34-306-033-0000 17-34-306-035-0000 17-34-306-046-0000 20-04-03-005-0000 20-04-03-005-0000 20-03-408-027-0000 20-03-408-027-0000 20-10-121-018-0000 20-10-121-018-0000 20-10-307-018-0000 20-10-307-018-0000 20-10-309-018-0000 20-10-309-018-0000 20-09-211-005-0000 20-09-211-005-0000 20-09-211-005-0000 20-09-211-005-0000 20-10-106-0021-0000 20-10-106-0021-0000 20-10-106-0021-0000 20-10-106-0021-0000 20-10-106-0010-0000 20-10-106-0010-0000 20-10-106-0010-0000 20-10-106-0010-0000 20-10-106-0010-0000 20-10-106-0010-0000 20-10-106-0010-0000 20-10-106-0010-0000 20-10-106-0010-0000 20-10-106-0010-0000 20-10-106-0010-0000 20-10-301-048-0000 20-10-318-002-0000 20-09-318-002-0000 20-09-318-002-0000 | 4247 S CALUMET AVE 4322 S PRAIRIE AVE 4324 W 56TH PL 5526 S LAFAYETTE AVE 3940 S WELLS ST 307 E PERSHING RD 4436 S VINCENNES AVE 29 E 36TH PL 3666 S WABASH AVE 3660 S WABASH AVE 3666 S WABASH AVE 10 E 37TH ST 3651 S INDIANA AVE 215 W 43RD ST 4319 S WELLS ST 542 E 44TH PL 4734 S PRINCETON AVE 209 E 50TH ST 5037 S INDIANA AVE 5131 S CALUMET AVE 5345 S STATE ST 4711 S CALUMET AVE 5345 S STATE ST 5471 S WABASH AVE 518 S MICHIGAN AVE 518 S MICHIGAN AVE 518 S MICHIGAN AVE 518 S MICHIGAN AVE 519 E GARFIELD BLVD 5351 S UNION AVE | Owned by City | RM-5 RM-5 RS-3 RS-3 RT-4 B3-3 RM-5 RM-5 RM-5 RM-5 RM-5 RM-5 B3-1 RS-3 RT-4 RS-3 RM-5 B3-3 RM-5 B3-3 RM-5 RM-5 RM-5 RM-5 RM-5 RM-5 RM-5 RM-5 | 3 GRAND BOULEVARD 3 GRAND BOULEVARD 3 GRAND BOULEVARD 3 WASHINGTON PARK 3 FULLER PARK 3 GRAND BOULEVARD 3 GRAND BOULEVARD 3 DOUGLAS 3 FULLER PARK 3 GRAND BOULEVARD 3 FULLER PARK 4 GRAND BOULEVARD 5 GRAND BOULEVARD 5 GRAND BOULEVARD 6 GRAND BOULEVARD 7 GRAND BOULEVAR | Partially Verified Partially Verified Unverified Unveri | |
| 20-03-123-018-0000 20-03-03-019-0000 20-16-206-054-0000 20-16-206-054-0000 20-04-201-017-0000 20-03-104-006-0000 20-03-407-037-0000 17-34-306-032-0000 17-34-306-033-0000 17-34-306-033-0000 17-34-306-039-0000 17-34-306-039-0000 17-34-306-039-0000 20-04-403-005-0000 20-04-403-005-0000 20-04-403-005-0000 20-01-121-018-0000 20-10-121-018-0000 20-10-121-018-0000 20-10-306-027-0000 20-10-306-027-0000 20-10-306-027-0000 20-10-10-50000 20-10-10-500000 20-10-10-50000 20-10-10-50000 20-10-10-50000 20-10-10-50000 20-10-10-50000 20-10-10-50000 20-10-10-50000 20-10-10-50000 20-10-10-50000 20-10-10-50000 20-10-10-50000 20-10-10-50000 20-10-10-50000 20-10-10-50000 20-10-10-500000 20-10-10-500000 20-10-10-500000 20-10-10-500000 20-10-10-500000 20-10-10-500000 20-10-10-501-048-0000 20-10-10-501-048-0000 20-10-318-022-0000 20-10-318-022-0000 | 4247 S CALUMET AVE 4322 S PRAIRIE AVE 344 W 56TH PL 526 S LAFAYETTE AVE 3940 S WELLS ST 307 E PERSHING RD 4436 S VINCENNES AVE 29 E 36TH PL 3656 S WABASH AVE 3660 S WABASH AVE 3660 S WABASH AVE 10 E 37TH ST 3651 S INDIANA AVE 215 W 43RD ST 4319 S WELLS ST 542 E 44TH PL 4734 S PRINCETON AVE 209 E 36TH ST 5037 S INDIANA AVE 5131 S CALUMET AVE 5131 S CALUMET AVE 5131 S CALUMET AVE 5130 S CARLIMET AVE 5131 S CALUMET AVE 5131 S WABASH AVE 315 W 48TH PL 5011 S SHIELDS AVE 4810 S WABASH AVE 518 E 49TH ST 5131 S WABASH AVE 5188 S MICHIGAN AVE 519 E GARFIELD BLVD 5511 S WABASH AVE 5188 S MICHIGAN AVE 519 E GARFIELD BLVD 5511 S UNION AVE 5511 S UNION AVE | Owned by City | RM-5 RM-5 RS-3 RS-3 RS-3 RT-4 B3-3 RM-5 RM-5 RM-5 RM-5 RM-5 RM-5 RM-5 RM-5 | 3 GRAND BOULEVARD 3 GRAND BOULEVARD 3 ENGLEWOOD 3 WASHINGTON PARK 3 FULLER PARK 3 GRAND BOULEVARD 3 GRAND BOULEVARD 3 GRAND BOULEVARD 3 DOUGLAS 3 FULLER PARK 3 FULLER PARK 3 GRAND BOULEVARD 3 GRAND BOULEVARD 3 WASHINGTON PARK 3 WASHINGTON PARK 3 WASHINGTON PARK 3 WASHINGTON PARK 3 FULLER PARK 3 FULLER PARK 3 GRAND BOULEVARD 3 FULLER PARK 3 GRAND BOULEVARD 3 WASHINGTON PARK 3 WASHINGTON PARK 3 WASHINGTON PARK 3 NEW CITY 3 WASHINGTON PARK | Partially Verified Partially Verified Unverified | |
| 20-03-123-018-0000 20-03-03-019-0000 20-16-206-054-0000 20-16-206-054-0000 20-03-104-006-0000 20-03-104-006-0000 20-03-407-037-0000 17-34-306-032-0000 17-34-306-033-0000 17-34-306-033-0000 17-34-306-033-0000 17-34-306-039-0000 17-34-306-039-0000 17-34-306-039-0000 17-34-306-039-0000 17-34-309-04-0000 20-04-03-005-0000 20-04-03-005-0000 20-04-03-005-0000 20-10-121-018-0000 20-10-121-018-0000 20-10-306-022-0000 20-10-306-022-0000 20-10-307-013-0000 20-10-309-054-0000 20-10-309-054-0000 20-10-309-054-0000 20-10-301-038-0000 20-10-301-038-0000 20-10-301-038-0000 20-10-301-038-0000 20-10-301-038-0000 20-10-301-038-0000 20-10-301-038-0000 20-10-301-038-0000 20-10-301-038-0000 20-10-301-038-0000 20-10-301-038-0000 20-10-301-038-0000 20-10-301-038-0000 20-10-314-001-0000 20-10-314-001-0000 20-10-314-001-0000 20-10-314-001-0000 20-10-314-001-0000 20-10-314-001-0000 20-10-314-001-0000 20-10-314-001-0000 | 4247 S CALUMET AVE 4322 S PRAIRIE AVE 344 W 56TH PL 5266 S LAFAYETTE AVE 3940 S WELLS ST 307 E PERSHING RD 4436 S VINCENNES AVE 29 E 36TH PL 3656 S WABASH AVE 3660 S WABASH AVE 3660 S WABASH AVE 10 E 37TH ST 3651 S INDIANA AVE 215 W 43RD ST 4319 S WELLS ST 542 E 44TH PL 4734 S PRINCETON AVE 209 E 50TH ST 5037 S INDIANA AVE 5131 S CALUMET AVE 5213 S CALUMET AVE 5213 S CALUMET AVE 5345 S STATE ST 4711 S CALUMET AVE 350 W GARFIELD BLVD 5422 S MICHIGAN AVE 315 W 48TH PL 5011 S SHIELDS AVE 318 E 49TH ST 5213 S WABASH AVE 318 E 49TH ST 5213 S WABASH AVE 318 E AGRIFLED BLVD 5351 S WABASH AVE 5168 S MICHIGAN AVE 5168 S MICHIGAN AVE 517 S WABASH AVE 518 S WABASH AVE 519 S GARFIELD BLVD 5351 S UNION AVE 5115 S UNION AVE 5115 S UNION AVE | Owned by City | RM-5 RM-5 RM-5 RS-3 RS-3 RT-4 B3-3 RM-5 RM-5 RM-5 RM-5 RM-5 RM-5 B3-1 RS-3 RT-4 RS-3 RM-5 B3-3 RM-5 B3-3 RM-5 RM-5 RM-5 RM-5 RM-5 RM-5 RM-5 RM-5 | 3 GRAND BOULEVARD 3 GRAND BOULEVARD 3 ENGLEWOOD 3 WASHINGTON PARK 3 FULLER PARK 3 GRAND BOULEVARD 3 GRAND BOULEVARD 3 DOUGLAS 3 PULLER PARK 3 FULLER PARK 3 GRAND BOULEVARD 3 GRAND BOULEVARD 3 WASHINGTON PARK 3 WASHINGTON PARK 3 WASHINGTON PARK 3 FULLER PARK 3 GRAND BOULEVARD 3 WASHINGTON PARK | Partially Verified Partially Verified Unverified Unveri | |
| 20-03-123-018-0000 20-03-03-019-0000 20-16-206-054-0000 20-16-206-054-0000 20-04-201-017-0000 20-03-104-006-0000 20-03-407-037-0000 17-34-306-032-0000 17-34-306-033-0000 17-34-306-033-0000 17-34-306-035-0000 17-34-306-046-0000 20-04-03-005-0000 20-03-408-027-0000 20-03-408-027-0000 20-03-408-027-0000 20-10-121-018-0000 20-10-121-018-0000 20-10-307-018-0000 20-10-307-018-0000 20-10-308-0000 20-10-308-0000 20-10-308-0000 20-10-308-0000 20-10-308-0000 20-10-308-0000 20-10-308-0000 20-10-308-0000 20-10-308-0000 20-10-308-0000 20-10-308-0000 20-10-308-0000 20-10-308-0000 20-10-308-0000 20-10-308-0000 20-10-308-0000 20-10-308-0000 20-10-308-0000 20-10-308-0000 20-10-308-0000 20-10-308-0000 20-10-308-0000 20-10-308-0000 20-10-308-0000 20-10-308-0000 20-10-318-002-0000 20-10-318-002-0000 20-10-318-002-0000 20-10-304-038-0000 20-10-304-038-0000 20-10-304-038-0000 20-10-304-038-0000 20-10-304-038-0000 20-10-304-038-0000 | 4247 S CALUMET AVE 4322 S PRAIRIE AVE 4342 S PRAIRIE AVE 3344 W 56TH PL 5526 S LAFAYETTE AVE 3940 S WELLS ST 307 E PERSHING RD 4436 S VINCENNES AVE 29 E 36TH PL 3666 S WABASH AVE 3666 S WABASH AVE 3666 S WABASH AVE 10 E 37TH ST 3651 S INDIANA AVE 215 W 43RD ST 4319 S WELLS ST 542 E 44TH PL 4734 S PRINCETON AVE 209 E 50TH ST 5037 S INDIANA AVE 5131 S CALUMET AVE 5345 S STATE ST 4711 S CALUMET AVE 5345 S STATE ST 5471 S WABASH AVE 315 W ABRHELD BLVD 5422 S MICHIGAN AVE 315 W ABASH AVE 3168 S MICHIGAN AVE 5121 S WABASH AVE 5121 S WABASH AVE 5121 S INDIANA AVE 5411 S INDIANA AVE 5214 S PRAIRIE AVE | Owned by City | RM-5 RM-5 RS-3 RS-3 RT-4 B3-3 RM-5 RM-5 RM-5 RM-5 RM-5 RM-5 B3-1 RS-3 RT-4 RS-3 RT-4 RS-3 RM-5 B3-3 RM-5 RM-5 RM-5 RM-5 RM-5 RM-5 RM-5 RM-5 | 3 GRAND BOULEVARD 3 GRAND BOULEVARD 3 GRAND BOULEVARD 3 FULLER PARK 3 FULLER PARK 3 DOUGLAS 3 FULLER PARK 3 GRAND BOULEVARD 3 GRAND BOULEVARD 3 GRAND BOULEVARD 3 GRAND BOULEVARD 4 GRAND BOULEVARD 5 GRAND BOULEVARD 5 GRAND BOULEVARD 7 GRAND BO | Partially Verified Partially Verified Unverified Unveri | |
| 20-03-123-018-0000 20-03-03-019-0000 20-16-206-054-0000 20-16-206-054-0000 20-04-201-017-0000 20-03-104-006-0000 20-03-407-037-0000 17-34-306-032-0000 17-34-306-033-0000 17-34-306-033-0000 17-34-306-033-0000 17-34-306-033-0000 17-34-306-033-0000 17-34-306-033-0000 17-34-306-033-0000 17-34-309-0000 20-04-030-0000 20-04-030-0000 20-04-030-0000 20-04-030-0000 20-01-121-018-0000 20-10-121-018-0000 20-10-306-007-0000 20-10-306-007-0000 20-10-307-013-0000 20-10-307-013-0000 20-10-307-013-0000 20-10-307-013-0000 20-10-307-013-0000 20-10-301-048-0000 20-10-310-048-0000 20-10-310-048-0000 20-10-311-048-0000 20-10-311-048-0000 20-10-311-048-0000 20-10-311-048-0000 20-10-311-048-0000 20-10-314-048-0000 20-10-314-048-0000 20-10-314-048-0000 20-10-314-048-0000 20-10-314-048-0000 20-10-314-048-0000 20-10-314-048-0000 20-10-314-048-0000 20-10-314-048-0000 20-10-314-048-0000 20-10-305-005-0000 | 4247 S CALUMET AVE 4322 S PRAIRIE AVE 344 W 56TH PL 526 S LAFAYETTE AVE 3940 S WELLS ST 307 E PERSHING RD 4436 S VINCENNES AVE 29 E 36TH PL 3656 S WABASH AVE 3660 S WABASH AVE 3660 S WABASH AVE 10 E 37TH ST 3651 S INDIANA AVE 215 W 43RD ST 4319 S WELLS ST 542 E 44TH PL 4734 S PRINCETON AVE 209 E 36TH ST 5037 S INDIANA AVE 5131 S CALUMET AVE 5131 S WABASH AVE 514 S SHELDS AVE 515 S WABASH AVE 516 S NICHIGAN AVE 518 E 49TH ST 5213 S WABASH AVE 518 S MICHIGAN AVE 519 E GARFIELD BLVD 5551 S UNION AVE 5411 S INDIANA AVE 5411 S INDIANA AVE 5412 S PRAIRIE AVE 5125 S PRAIRIE AVE | Owned by City | RM-5 RM-5 RS-3 RS-3 RS-3 RT-4 B3-3 RM-5 RM-5 RM-5 RM-5 RM-5 RM-5 RM-5 RM-5 | 3 GRAND BOULEVARD 3 GRAND BOULEVARD 3 ENGLEWOOD 3 WASHINGTON PARK 3 FULLER PARK 3 GRAND BOULEVARD 3 GRAND BOULEVARD 3 GRAND BOULEVARD 3 DOUGLAS 3 FULLER PARK 3 FULLER PARK 3 GRAND BOULEVARD 3 GRAND BOULEVARD 3 GRAND BOULEVARD 4 WASHINGTON PARK 5 WASHINGTON PARK 6 GRAND BOULEVARD 7 FULLER PARK 7 FULLER PARK 7 FULLER PARK 7 FULLER PARK 7 WASHINGTON PARK 7 GRAND BOULEVARD | Partially Verified Partially Verified Unverified Unveri | |
| 20-03-123-018-0000 20-03-03-019-0000 20-16-206-054-0000 20-16-206-054-0000 20-03-104-006-0000 20-03-104-006-0000 20-03-407-037-0000 17-34-306-032-0000 17-34-306-032-0000 17-34-306-033-0000 17-34-306-033-0000 17-34-306-038-0000 17-34-306-038-0000 17-34-306-038-0000 17-34-306-038-0000 17-34-309-04-09-0000 20-04-03-005-0000 20-04-03-005-0000 20-03-08-027-0000 20-10-121-018-0000 20-10-121-018-0000 20-10-307-013-0000 20-10-307-013-0000 20-10-307-013-0000 20-10-308-0000 20-10-308-0000 20-10-308-0000 20-10-309-055-0000 20-10-308-0000 20-10-308-0000 20-10-308-0000 20-10-308-0000 20-10-308-0000 20-10-308-0000 20-10-308-0000 20-10-308-0000 20-10-308-0000 20-10-308-0000 20-10-308-0000 20-10-308-0000 20-10-308-0000 20-10-308-0000 20-10-314-004-0000 20-10-314-004-0000 20-10-314-004-0000 20-10-308-008-0000 20-10-308-008-0000 20-10-308-008-0000 20-10-308-008-0000 | 4247 S CALUMET AVE 4322 S PRAIRIE AVE 344 W 56TH PL 5266 S LAFAYETTE AVE 3940 S WELLS ST 307 E PERSHING RD 4436 S VINCENNES AVE 29 E 36TH PL 3656 S WABASH AVE 3660 S WABASH AVE 3660 S WABASH AVE 10 E 37TH ST 3651 S INDIANA AVE 215 W 43RD ST 4319 S WELLS ST 542 E 44TH PL 4734 S PRINCETON AVE 209 E 50TH ST 5037 S INDIANA AVE 5131 S CALUMET AVE 5131 S CALUMET AVE 5345 S STATE ST 4711 S CALUMET AVE 350 W GARFIELD BLVD 5422 S MICHIGAN AVE 315 W 48RH PL 5011 S SHELDS AVE 4810 S WABASH AVE 318 E 49TH ST 5213 S WABASH AVE 318 S AGRIFIELD BLVD 5351 S LUNION AVE 5141 S INDIANA AVE 5145 S WABASH AVE 5145 S WABASH AVE 5145 S WABASH AVE 5141 S INDIANA AVE 5155 S PRAIRIE AVE 5143 S PRAIRIE AVE | Owned by City | RM-5 RM-5 RM-5 RS-3 RS-3 RT-4 B3-3 RM-5 RM-5 RM-5 RM-5 RM-5 RM-5 B3-1 RS-3 RT-4 RS-3 RM-5 B3-3 RT-4 RS-3 RM-5 RM-5 RM-5 RM-5 RM-5 RM-5 RM-5 RM-5 | 3 GRAND BOULEVARD 3 GRAND BOULEVARD 3 ENGLEWOOD 3 WASHINGTON PARK 3 FULLER PARK 3 GRAND BOULEVARD 3 GRAND BOULEVARD 3 DOUGLAS 3 FULLER PARK 3 FULLER PARK 3 GRAND BOULEVARD 3 GRAND BOULEVARD 3 WASHINGTON PARK 3 WASHINGTON PARK 3 WASHINGTON PARK 3 GRAND BOULEVARD 3 FULLER PARK 3 GRAND BOULEVARD 3 FULLER PARK 3 GRAND BOULEVARD 3 FULLER PARK 3 GRAND BOULEVARD 3 GRAND BOULEVARD 3 GRAND BOULEVARD 3 GRAND BOULEVARD 3 WASHINGTON PARK 3 GRAND BOULEVARD 3 WASHINGTON PARK 3 WASHINGTON PARK 3 GRAND BOULEVARD 3 WASHINGTON PARK 3 GRAND BOULEVARD | Partially Verified Partially Verified Unverified Unveri | |
| 20-03-123-018-0000 20-03-03-019-0000 20-16-206-054-0000 20-16-206-054-0000 20-04-201-017-0000 20-03-104-006-0000 20-03-407-037-0000 17-34-306-032-0000 17-34-306-033-0000 17-34-306-033-0000 17-34-306-033-0000 17-34-306-033-0000 17-34-306-033-0000 17-34-306-033-0000 17-34-306-033-0000 17-34-309-0000 20-04-030-0000 20-04-030-0000 20-04-030-0000 20-04-030-0000 20-01-121-018-0000 20-10-121-018-0000 20-10-306-007-0000 20-10-306-007-0000 20-10-307-013-0000 20-10-307-013-0000 20-10-307-013-0000 20-10-307-013-0000 20-10-307-013-0000 20-10-301-048-0000 20-10-310-048-0000 20-10-310-048-0000 20-10-311-048-0000 20-10-311-048-0000 20-10-311-048-0000 20-10-311-048-0000 20-10-311-048-0000 20-10-314-048-0000 20-10-314-048-0000 20-10-314-048-0000 20-10-314-048-0000 20-10-314-048-0000 20-10-314-048-0000 20-10-314-048-0000 20-10-314-048-0000 20-10-314-048-0000 20-10-314-048-0000 20-10-305-005-0000 | 4247 S CALUMET AVE 4322 S PRAIRIE AVE 344 W 56TH PL 526 S LAFAYETTE AVE 3940 S WELLS ST 307 E PERSHING RD 4436 S VINCENNES AVE 29 E 36TH PL 3656 S WABASH AVE 3660 S WABASH AVE 3660 S WABASH AVE 10 E 37TH ST 3651 S INDIANA AVE 215 W 43RD ST 4319 S WELLS ST 542 E 44TH PL 4734 S PRINCETON AVE 209 E 36TH ST 5037 S INDIANA AVE 5131 S CALUMET AVE 5131 S WABASH AVE 514 S SHELDS AVE 515 S WABASH AVE 516 S NICHIGAN AVE 518 E 49TH ST 5213 S WABASH AVE 518 S MICHIGAN AVE 519 E GARFIELD BLVD 5551 S UNION AVE 5411 S INDIANA AVE 5411 S INDIANA AVE 5412 S PRAIRIE AVE 5125 S PRAIRIE AVE | Owned by City | RM-5 RM-5 RS-3 RS-3 RS-3 RT-4 B3-3 RM-5 RM-5 RM-5 RM-5 RM-5 RM-5 RM-5 RM-5 | 3 GRAND BOULEVARD 3 GRAND BOULEVARD 3 ENGLEWOOD 3 WASHINGTON PARK 3 FULLER PARK 3 GRAND BOULEVARD 3 GRAND BOULEVARD 3 GRAND BOULEVARD 3 DOUGLAS 3 FULLER PARK 3 FULLER PARK 3 GRAND BOULEVARD 3 GRAND BOULEVARD 4 SULLER PARK 5 WASHINGTON PARK 6 WASHINGTON PARK 7 WASHINGTON PARK 8 WASHINGTON PARK 9 WASHINGTON PARK 9 WASHINGTON PARK 1 FULLER PARK 1 FULLER PARK 1 FULLER PARK 1 GRAND BOULEVARD 1 WASHINGTON PARK 1 WASHINGTON PARK 1 WASHINGTON PARK 2 WASHINGTON PARK 3 WASHINGTON PARK | Partially Verified Partially Verified Unverified Unveri | |
| 20-03-123-018-0000 20-03-03-019-0000 20-16-206-054-0000 20-16-206-054-0000 20-04-201-017-0000 20-03-104-006-0000 20-03-104-006-0000 20-03-407-037-0000 17-34-306-032-0000 17-34-306-033-0000 17-34-306-033-0000 17-34-306-035-0000 17-34-306-046-0000 20-03-408-030-0000 20-03-408-030-0000 20-03-408-030-0000 20-03-408-030-0000 20-03-408-030-0000 20-10-121-018-0000 20-10-121-018-0000 20-10-306-007-0000 20-10-307-018-0000 20-10-309-018-0000 20-10-309-218-005-0000 20-10-10-0000 20-10-10-0000 20-10-110-020000 20-10-110-020000 20-10-110-020000 20-10-110-030-0000 20-10-110-030-0000 20-10-110-030-0000 20-10-110-030-0000 20-10-110-030-0000 20-10-110-030-0000 20-10-110-030-0000 20-10-110-030-0000 20-10-110-030-0000 20-10-110-030-0000 20-10-314-00000 20-10-314-00000 20-10-314-00000 20-10-305-000000 20-10-305-0000000 20-10-305-0000000 20-10-305-00000000 20-10-305-0000000000000000000000000000000 | 4247 S CALUMET AVE 4322 S PRAIRIE AVE 4322 S PRAIRIE AVE 3344 W 56TH PL 5526 S LAFAYETTE AVE 3940 S WELLS ST 307 E PERSHING RD 4436 S VINCENNES AVE 29 E 36TH PL 3666 S WABASH AVE 3666 S WABASH AVE 3666 S WABASH AVE 10 E 37TH ST 3651 S INDIANA AVE 215 W 43RD ST 4319 S WELLS ST 542 E 44TH PL 4734 S PRINCETON AVE 209 E 50TH ST 5037 S INDIANA AVE 5131 S CALUMET AVE 5345 S STATE ST 4711 S CALUMET AVE 5345 S STATE ST 542 E ANGHIGAN AVE 315 W ABASH AVE 315 W ABASH AVE 315 W ABASH AVE 5118 S MICHIGAN AVE 5118 S MICHIGAN AVE 5118 INDIANA AVE 5118 S PRAIRIE AVE 5133 S PRAIRIE AVE | Owned by City | RM-5 RM-5 RS-3 RS-3 RS-3 RT-4 B3-3 RM-5 RM-5 RM-5 RM-5 RM-5 RM-5 B3-1 RS-3 RT-4 RS-3 RM-5 B3-3 RM-5 B3-3 RM-5 RM-5 RM-5 RM-5 RM-5 RM-5 RM-5 RM-5 | 3 GRAND BOULEVARD 3 GRAND BOULEVARD 3 GRAND BOULEVARD 3 FULLER PARK 3 FULLER PARK 3 DOUGLAS 3 FULLER PARK 3 GRAND BOULEVARD 3 WASHINGTON PARK 3 WASHINGTON PARK 3 WASHINGTON PARK 3 WASHINGTON PARK 3 FULLER PARK 3 GRAND BOULEVARD 3 GRAND BOULEVARD 3 GRAND BOULEVARD 3 GRAND BOULEVARD 3 WASHINGTON PARK | Partially Verified Partially Verified Unverified | |
| 20-03-123-018-0000 20-03-03-019-0000 20-16-206-054-0000 20-16-206-054-0000 20-04-201-017-0000 20-03-104-006-0000 20-03-407-037-0000 17-34-306-032-0000 17-34-306-033-0000 17-34-306-033-0000 17-34-306-033-0000 17-34-306-033-0000 17-34-306-033-0000 17-34-309-0000 20-04-403-005-0000 20-04-403-005-0000 20-04-403-005-0000 20-04-403-005-0000 20-10-121-005-0000 20-10-121-018-0000 20-10-306-007-0000 20-10-306-007-0000 20-10-306-007-0000 20-10-306-007-0000 20-10-306-007-0000 20-10-307-013-0000 20-10-307-013-0000 20-10-307-013-0000 20-10-301-0308-0000 20-10-301-0308-0000 20-10-301-0308-0000 20-10-301-0308-0000 20-10-301-0308-0000 20-10-301-0308-0000 20-10-301-0308-0000 20-10-301-0308-0000 20-10-301-0308-0000 20-10-301-0308-0000 20-10-305-005-0000 20-10-305-005-0000 20-10-305-005-0000 20-10-305-005-0000 20-10-305-005-0000 20-10-305-005-0000 20-10-305-005-0000 20-10-305-005-0000 20-10-305-005-00000 20-10-305-005-00000 20-10-305-005-00000 20-10-305-005-000000 20-10-305-005-00000 20-10-305-005-00000 20-10-305-005-00000 | 4247 S CALUMET AVE 4322 S PRAIRIE AVE 344 W 56TH PL 526 S LAFAYETTE AVE 3940 S WELLS ST 307 E PERSHING RD 4436 S VINCENNES AVE 29 E 36TH PL 3656 S WABASH AVE 3660 S WABASH AVE 3660 S WABASH AVE 10 E 37TH ST 3651 S INDIANA AVE 215 W 43RD ST 4319 S WELLS ST 542 E 44TH PL 5037 S INDIANA AVE 5037 S INDIANA AVE 5131 S CALUMET AVE 5037 S INDIANA AVE 5131 S CALUMET AVE 5131 S WABASH AVE 5131 S WABASH AVE 5131 S WABASH AVE 5131 S WABASH AVE 5131 S INDIANA AVE 5132 S WABASH AVE 5133 S WABASH AVE 5133 S PRAIRIE AVE 5133 S PRAIRIE AVE 5133 S PRAIRIE AVE 5133 S PRAIRIE AVE | Owned by City | RM-5 RM-5 RS-3 RS-3 RS-3 RT-4 B3-3 RM-5 RM-5 RM-5 RM-5 RM-5 RM-5 RM-5 RM-5 | 3 GRAND BOULEVARD 3 GRAND BOULEVARD 3 ENGLEWOOD 3 WASHINGTON PARK 3 FULLER PARK 3 GRAND BOULEVARD 3 GRAND BOULEVARD 3 DOUGLAS 3 FULLER PARK 3 FULLER PARK 3 GRAND BOULEVARD 3 GRAND BOULEVARD 3 GRAND BOULEVARD 4 WASHINGTON PARK 5 WASHINGTON PARK 5 WASHINGTON PARK 6 GRAND BOULEVARD 7 FULLER PARK 7 FULLER PARK 7 FULLER PARK 7 FULLER PARK 8 GRAND BOULEVARD 9 GRAND BOULEVARD 9 GRAND BOULEVARD 10 GRAND BOULEVARD 11 GRAND BOULEVARD 12 WASHINGTON PARK 13 WASHINGTON PARK 14 WASHINGTON PARK 15 WASHINGTON PARK 16 WASHINGTON PARK 17 WASHINGTON PARK 18 WASHINGTON PARK 1 | Partially Verified Partially Verified Unverified Unveri | |
| 20-03-123-018-0000 20-03-03-019-0000 20-16-206-054-0000 20-16-206-054-0000 20-03-104-006-0000 20-03-104-006-0000 20-03-407-037-0000 17-34-306-032-0000 17-34-306-032-0000 17-34-306-033-0000 17-34-306-033-0000 17-34-306-038-0000 17-34-306-038-0000 17-34-306-038-0000 17-34-306-038-0000 17-34-309-0000 20-04-03-008-0000 20-04-03-008-0000 20-04-03-008-0000 20-03-08-009-201-048-0000 20-10-121-018-0000 20-10-307-013-0000 20-10-307-013-0000 20-10-307-013-0000 20-10-308-0000 20-10-308-0000 20-10-308-0000 20-10-308-0000 20-10-308-0000 20-10-308-0000 20-10-308-0000 20-10-308-0000 20-10-308-0000 20-10-308-0000 20-10-308-0000 20-10-308-0000 20-10-308-0000 20-10-308-0000 20-10-308-0000 20-10-308-0000 20-10-308-0000 20-10-314-004-0000 20-10-314-004-0000 20-10-314-005-0000 20-10-308-008-0000 20-10-308-008-0000 20-10-308-008-0000 20-10-308-008-0000 20-10-308-008-0000 20-10-308-008-0000 20-10-308-008-0000 20-10-308-008-0000 20-10-308-008-0000 20-10-308-008-0000 20-10-308-008-0000 20-10-308-008-0000 20-10-308-008-0000 20-10-308-008-0000 20-10-308-008-0000 20-10-308-008-0000 20-10-308-008-0000 20-10-308-008-0000 20-10-308-008-0000 20-10-308-008-0000 20-10-308-008-0000 20-10-308-008-0000 20-10-308-008-0000 20-10-308-008-0000 20-10-308-008-0000 20-10-308-008-0000 20-10-308-008-0000 20-10-308-008-0000 20-10-308-008-0000 20-10-308-008-0000 20-10-308-008-0000 20-10-308-008-0000 20-10-308-008-0000 20-10-308-008-0000 20-10-308-008-0000 20-10-308-008-0000 20-10-308-008-0000 20-10-308-008-0000 20-10-308-008-0000 20-10-308-008-0000 20-10-308-008-0000 20-10-308-008-0000 20-10-308-008-0000 20-10-308-008-0000 20-10-308-008-0000 20-10-308-008-0000 20-10-308-008-0000 20-10-308-008-0000 20-10-308-008-0000 20-10-308-008-0000 20-10-308-008-0000 20-10-308-008-0000 20-10-308-008-0000 20-10-308-008-0000 20-10-308-008-0000 20-10-308-008-0000 20-10-308-008-0000 | 4247 S CALUMET AVE 4322 S PRAIRIE AVE 344 W 56TH PL 5265 LAFAYETTE AVE 3940 S WELLS ST 307 E PERSHING RD 4436 S VINCENNES AVE 29 E 36TH PL 3656 S WABASH AVE 3660 S WABASH AVE 3660 S WABASH AVE 10 E 37TH ST 3651 S INDIANA AVE 215 W 43RD ST 4319 S WELLS ST 542 E 44TH PL 4734 S PRINCETON AVE 209 E 50TH ST 5037 S INDIANA AVE 5131 S CALUMET AVE 5131 S CALUMET AVE 5345 S STATE ST 4711 S CALUMET AVE 350 W GARFIELD BLVD 5422 S MICHIGAN AVE 315 W 48TH PL 5011 S SHELDS AVE 4810 S WABASH AVE 315 W ABASH AVE 5135 S WABASH AVE 5135 S WABASH AVE 5135 S WABASH AVE 5141 S INDIANA AVE 5158 S WABASH AVE 5141 S INDIANA AVE 5159 S PRAIRIE AVE 5143 S PRAIRIE AVE 5143 S PRAIRIE AVE 5143 S PRAIRIE AVE 5145 S PRAIRIE AVE | Owned by City | RM-5 RM-5 RM-5 RS-3 RS-3 RT-4 B3-3 RM-5 RM-5 RM-5 RM-5 RM-5 RM-5 B3-1 RS-3 RT-4 RS-3 RM-5 B3-3 RT-4 RS-3 RM-5 RM-5 RM-5 RM-5 RM-5 RM-5 RM-5 RM-5 | 3 GRAND BOULEVARD 3 GRAND BOULEVARD 3 GRAND BOULEVARD 3 WASHINGTON PARK 3 FULLER PARK 3 DOUGLAS 3 FULLER PARK 3 FULLER PARK 3 GRAND BOULEVARD 3 GRAND BOULEVARD 3 GRAND BOULEVARD 3 WASHINGTON PARK 3 WASHINGTON PARK 3 WASHINGTON PARK 3 WASHINGTON PARK 3 FULLER PARK 3 WASHINGTON PARK 3 GRAND BOULEVARD | Partially Verified Partially Verified Unverified Unveri | |
| 20-03-123-018-0000 20-03-03-019-0000 20-16-206-054-0000 20-16-206-054-0000 20-04-201-017-0000 20-03-104-006-0000 20-03-107-0000 21-03-104-006-0000 21-03-106-03-0000 21-33-306-033-0000 21-33-306-033-0000 21-33-306-033-0000 21-33-306-033-0000 21-33-306-035-0000 20-03-408-030-0000 20-03-408-030-0000 20-03-408-030-0000 20-03-408-030-0000 20-03-10-10-10-10-0000 20-10-121-018-0000 20-10-121-018-0000 20-10-307-018-0000 20-10-307-018-0000 20-10-309-918-005-0000 20-10-309-918-005-0000 20-10-106-0021-0000 20-10-106-0021-0000 20-10-106-0021-0000 20-10-110-029-0000 20-10-314-00000 20-10-314-00000 20-10-314-00000 20-10-314-00000 20-10-314-00000 20-10-314-00000 20-10-314-00000 20-10-314-00000 20-10-316-0000 20-10-316-0000 20-10-305-005-0000 20-10-305-005-0000 20-10-305-005-0000 20-10-305-005-0000 20-10-305-005-0000 20-10-305-005-0000 20-10-305-005-0000 20-10-305-005-0000 20-10-305-005-0000 20-10-305-005-0000 20-10-305-005-0000 20-10-305-005-0000 20-10-305-005-0000 20-10-305-005-0000 20-10-305-005-0000 20-10-316-0000 20-03-316-030-0000 | 4247 S CALUMET AVE 4322 S PRAIRIE AVE 344 W 56TH PL 5256 S LAFAYETTE AVE 3940 S WELLS ST 307 E PERSHING RD 4436 S VINCENNES AVE 29 E 36TH PL 3666 S WABASH AVE 3660 S WABASH AVE 3660 S WABASH AVE 10 E 37TH ST 3651 S INDIANA AVE 215 W 43RD ST 4319 S WELLS ST 542 E 44TH PL 4734 S PRINCETON AVE 209 E 50TH ST 5037 S INDIANA AVE 5131 S CALUMET AVE 5345 S STATE ST 4711 S CALUMET AVE 5345 S STATE ST 4711 S CALUMET AVE 350 W GARFIELD BLVD 5422 S MICHIGAN AVE 315 W 48RH PL 5011 S SHIELDS AVE 4810 S WABASH AVE 318 E 49TH ST 513 S WABASH AVE 5168 S MICHIGAN AVE 5129 E GARFIELD BLVD 5351 S UNION AVE 5118 S INDIANA AVE 5129 S PRAIRIE AVE 5143 S PRAIRIE AVE 5143 S PRAIRIE AVE 5143 S PRAIRIE AVE 5143 S PRAIRIE AVE 5145 S PRAIRIE AVE 5145 S PRAIRIE AVE 5215 S PRAIRIE AVE | Owned by City | RM-5 RM-5 RM-5 RS-3 RS-3 RT-4 B3-3 RM-5 RM-5 RM-5 RM-5 RM-5 RM-5 B3-1 RS-3 RT-4 RS-3 RM-5 B3-1 RS-3 RT-4 RS-3 RM-5 B3-1 RS-3 RM-5 B3-1 RS-3 RM-5 B3-1 RS-3 RM-5 RM-5 RM-5 RM-5 RM-5 RM-5 RM-5 RM-5 | 3 GRAND BOULEVARD 3 GRAND BOULEVARD 3 GRAND BOULEVARD 3 ENGLEWOOD 3 WASHINGTON PARK 3 FULLER PARK 3 GRAND BOULEVARD 3 DOUGLAS 3 FULLER PARK 3 GRAND BOULEVARD 4 GRAND BOULEVARD 5 GRAND BOULEVARD 5 GRAND BOULEVARD 6 GRAND BOULEVARD 7 GRAND BOULEVARD | Partially Verified Partially Verified Unverified Unveri | |
| 20-03-123-018-0000 20-03-03-019-0000 20-16-206-054-0000 20-16-206-054-0000 20-04-201-017-0000 20-03-104-006-0000 20-03-107-0000 21-03-107-0000 21-03-108-0000 21-03-108-0000 21-03-108-0000 21-03-108-0000 21-03-108-0000 21-03-108-0000 20-03-108-0000 20-03-108-0000 20-03-108-0000 20-03-108-0000 20-10-121-018-0000 20-10-121-018-0000 20-10-130-0000 20-10-131-00000 20-10-131-00000 20-10-131-00000 20-10-131-00000 20-10-131-00000 20-10-131-00000 20-10-131-00000 20-10-131-00000 20-10-131-00000 20-10-131-00000 20-10-131-00000 20-10-131-00000 20-10-131-00000 20-10-301-038-0000 20-10-301-038-0000 20-10-301-038-0000 20-10-301-038-0000 20-10-301-038-0000 20-10-301-038-0000 20-10-301-038-0000 20-10-301-038-0000 20-10-301-038-0000 20-10-301-034-038-0000 20-10-301-034-038-0000 20-10-305-008-0000 20-10-305-008-0000 20-10-305-008-0000 20-10-305-008-0000 20-10-305-008-0000 20-03-316-030-0000 20-03-316-030-0000 20-03-316-030-0000 20-03-316-030-0000 20-03-316-030-0000 20-03-316-030-0000 20-03-316-030-0000 20-03-316-030-0000 20-03-316-030-0000 20-03-222-072-0000 | 4247 S CALUMET AVE 4322 S PRAIRIE AVE 344 W 56TH PL 526 S LAFAYETTE AVE 3940 S WELLS ST 307 E PERSHING RD 4436 S VINCENNES AVE 29 E 36TH PL 3656 S WABASH AVE 3660 S WABASH AVE 3660 S WABASH AVE 10 E 37TH ST 3651 S INDIANA AVE 215 W 43RD ST 4319 S WELLS ST 542 E 44TH PL 4734 S PRINCETON AVE 209 E 50TH ST 5037 S INDIANA AVE 5131 S CALUMET AVE 5138 S CALUMET AVE 5138 S CALUMET AVE 5139 S WABASH AVE 315 W 48TH PL 5011 S SHIELDS AVE 411 S INDIANA AVE 515 S WABASH AVE 516 S MICHIGAN AVE 517 S SHIELDS AVE 518 S MICHIGAN AVE 518 S MCHIGAN AVE 519 E GARFIELD BLVD 5411 S INDIANA AVE 519 E GARFIELD BLVD 5415 S PRAIRIE AVE 5411 S INDIANA AVE 519 F GARFIELD BLVD 5415 S PRAIRIE AVE 5411 S INDIANA AVE 5411 S INDIANA AVE 5412 S PRAIRIE AVE 5413 S PRAIRIE AVE 5413 S PRAIRIE AVE 5413 S PRAIRIE AVE 5413 S WABASH AVE | Owned by City Ow | RM-5 RM-5 RM-5 RS-3 RS-3 RT-4 B3-3 RM-5 RM-5 RM-5 RM-5 RM-5 RM-5 B3-1 RS-3 RT-4 RS-3 RM-5 B3-3 RM-5 B3-3 RM-5 RM-5 RM-5 RM-5 RM-5 RM-5 RM-5 RM-5 | 3 GRAND BOULEVARD 3 GRAND BOULEVARD 3 ENGLEWOOD 3 WASHINGTON PARK 3 FULLER PARK 3 GRAND BOULEVARD 3 GRAND BOULEVARD 3 GRAND BOULEVARD 3 DOUGLAS 3 FULLER PARK 3 FULLER PARK 3 GRAND BOULEVARD 3 GRAND BOULEVARD 3 GRAND BOULEVARD 3 WASHINGTON PARK 3 WASHINGTON PARK 3 WASHINGTON PARK 3 FULLER PARK 3 FULLER PARK 3 FULLER PARK 3 FULLER PARK 3 GRAND BOULEVARD 3 WASHINGTON PARK | Partially Verified Partially Verified Unverified | |
| 20-03-123-018-0000 20-03-03-019-0000 20-16-206-054-0000 20-16-206-054-0000 20-03-104-006-0000 20-03-104-006-0000 20-03-407-037-0000 17-34-306-032-0000 17-34-306-033-0000 17-34-306-033-0000 17-34-306-033-0000 17-34-306-039-0000 17-34-309-040-0000 20-04-403-005-0000 20-04-403-005-0000 20-04-403-005-0000 20-10-121-005-0000 20-10-121-018-0000 20-10-306-022-0000 20-10-306-022-0000 20-10-306-021-0000 20-10-306-021-0000 20-10-306-021-0000 20-10-306-021-0000 20-10-306-021-0000 20-10-306-021-0000 20-10-306-021-0000 20-10-306-021-0000 20-10-306-021-0000 20-10-306-021-0000 20-10-306-021-0000 20-10-306-005-0000 20-10-306-005-0000 20-10-306-005-0000 20-10-306-005-0000 20-10-306-005-0000 20-10-306-005-0000 20-10-305-005-0000 20-10-305-005-0000 20-10-305-005-0000 20-10-305-005-0000 20-10-305-005-0000 20-10-305-005-0000 20-10-305-005-0000 20-10-305-005-0000 20-10-305-005-0000 20-10-305-005-0000 20-10-305-005-0000 20-10-305-005-0000 20-10-305-005-0000 20-10-305-005-0000 20-10-305-005-0000 20-10-305-005-0000 20-10-305-005-0000 20-10-305-005-0000 20-10-305-005-0000 20-10-305-005-0000 20-10-305-005-0000 20-10-305-005-0000 20-10-305-005-0000 20-10-305-005-0000 20-10-305-005-0000 20-10-305-005-0000 20-10-305-005-0000 | 4247 S CALUMET AVE 4322 S PRAIRIE AVE 344 W 56TH PL 526 S LAFAYETTE AVE 3940 S WELLS ST 307 E PERSHING RD 4436 S VINCENNES AVE 29 E 36TH PL 3656 S WABASH AVE 3660 S WABASH AVE 3660 S WABASH AVE 10 E 37TH ST 3651 S INDIANA AVE 215 W 43RD ST 4319 S WELLS ST 542 E 44TH PL 4734 S PRINCETON AVE 209 E 50TH ST 5037 S INDIANA AVE 5131 S CALUMET AVE 5345 S TATE ST 4711 S CALUMET AVE 5345 S TATE ST 547 E 44TH PL 511 S SHIELDS AVE 4810 S WABASH AVE 5135 C ALUMET AVE 5131 S CALUMET AVE 5131 S CALUMET AVE 5135 S WABASH AVE 315 W 48TH PL 5011 S SHIELDS AVE 4810 S WABASH AVE 318 E 49TH ST 513 S WABASH AVE 318 E 49TH ST 513 S WABASH AVE 5135 S PRAIRIE AVE 5135 PRAIRIE AVE 5135 PRAIRIE AVE 5137 S PRAIRIE AVE 5137 S PRAIRIE AVE 5138 S PRAIRIE AVE 5131 S PRAIRIE AVE 5131 S PRAIRIE AVE 5131 S PRAIRIE AVE 5141 S INDIANA AVE 5152 S PRAIRIE AVE 5143 S PRAIRIE AVE 5153 S PRAIRIE AVE 5153 S PRAIRIE AVE 5153 S PRAIRIE AVE 5151 S WABASH AVE 5152 S PRAIRIE AVE 5152 S WABASH AVE 5152 S PRAIRIE AVE 5153 S PRAIRIE AVE 5153 S PRAIRIE AVE 5154 S WELLS ST 5021 S WABLS ST 5031 S WABLS ST 5031 S WABLS ST 5031 S WABLS ST 5032 S WABLS ST 5031 S WABLS ST 5032 S WABLS ST 5033 S WABLS ST 5034 S WABLS ST 5035 S WABLS ST 5036 S WABLS ST 5036 S WABLS ST 5037 S PRAIRIE AVE 504 S PRAIRIE AVE 504 S PRAIRIE AVE 505 S S MELLS ST 5031 S WABLS ST | Owned by City | RM-5 RM-5 RM-5 RS-3 RS-3 RT-4 B3-3 RM-5 RM-5 RM-5 RM-5 RM-5 RM-5 RM-5 RM-5 | 3 GRAND BOULEVARD 3 GRAND BOULEVARD 3 ENGLEWOOD 3 WASHINGTON PARK 3 FULLER PARK 3 GRAND BOULEVARD 3 GRAND BOULEVARD 3 DOUGLAS 3 FULLER PARK 3 GRAND BOULEVARD 3 GRAND BOULEVARD 3 GRAND BOULEVARD 3 WASHINGTON PARK 3 WASHINGTON PARK 3 WASHINGTON PARK 3 FULLER PARK 3 FULLER PARK 3 FULLER PARK 3 GRAND BOULEVARD 3 GRAND BOULEVARD 3 GRAND BOULEVARD 3 GRAND BOULEVARD 3 WASHINGTON PARK 4 WASHINGTON PARK 5 FULLER PARK 5 WASHINGTON PARK 6 GRAND BOULEVARD 7 WASHINGTON PARK 7 WASHINGTON PARK 8 WASHINGTON PARK 9 WASHINGTON PARK 9 WASHINGTON PARK 10 WASHINGTON PARK 11 WASHINGTON PARK 12 WASHINGTON PARK 13 WASHINGTON PARK 14 GRAND BOULEVARD 15 WASHINGTON PARK 16 GRAND BOULEVARD 17 WASHINGTON PARK 17 GRAND BOULEVARD 18 GRAND BOULEVARD 18 GRAND BOULEVARD 18 GRAND BOULEVARD 19 GRAND BOULEVARD 19 GRAND BOULEVARD 19 GRAND BOULEVARD 10 GRAND BOULEVARD 10 GRAND BOULEVARD 10 GRAND BOULEVARD 10 GRAND BOULEVARD 11 GRAND BOULEVARD 12 GRAND BOULEVARD 13 GRAND BOULEVARD 14 GRAND BOULEVARD 15 GRAND BOULEVARD 16 GRAND BOULEVARD 17 GRAND BOULEVARD 18 GRAND BOULEVARD | Partially Verified Partially Verified Unverified | |
| 20-03-123-018-0000 20-03-03-019-0000 20-16-206-054-0000 20-16-206-054-0000 20-16-206-054-0000 20-03-104-006-0000 20-03-407-037-0000 17-34-306-032-0000 17-34-306-032-0000 17-34-306-033-0000 17-34-306-035-0000 17-34-306-035-0000 17-34-306-035-0000 17-34-306-036-0000 20-03-408-027-0000 20-03-408-027-0000 20-03-408-027-0000 20-10-121-018-0000 20-10-121-018-0000 20-10-121-018-0000 20-10-307-018-0000 20-10-307-018-0000 20-10-307-018-0000 20-10-307-018-0000 20-10-308-018-018-018-018-018-018-018-018-018-0 | 4247 S CALUMET AVE 4322 S PRAIRIE AVE 344 W 56TH PL 5256 S LAFAYETTE AVE 3940 S WELLS ST 307 E PERSHING RD 4436 S VINCENNES AVE 29 E 36TH PL 3666 S WABASH AVE 3660 S WABASH AVE 3660 S WABASH AVE 10 E 37TH ST 3651 S INDIANA AVE 215 W 43RD ST 4319 S WELLS ST 42 E 44TH PL 4734 S PRINCETON AVE 209 E 50TH ST 5037 S INDIANA AVE 5131 S CALUMET AVE 5345 S STATE ST 4711 S CALUMET AVE 5345 S STATE ST 4711 S CALUMET AVE 350 W GARFIELD BLVD 5422 S MICHIGAN AVE 315 W 48RS HP P 5011 S SHIELDS AVE 4810 S WABASH AVE 318 E 49TH ST 513 S VABASH AVE 5168 S MICHIGAN AVE 5125 S WABASH AVE 5168 S MICHIGAN AVE 517 S PRAIRIE AVE | Owned by City | RM-5 RM-5 RM-5 RS-3 RS-3 RT-4 B3-3 RM-5 RM-5 RM-5 RM-5 RM-5 RM-5 B3-1 RS-3 RT-4 RS-3 RM-5 B3-1 RS-3 RT-4 RS-3 RT-4 RS-3 RM-5 B3-1 RS-3 RM-5 B3-1 RS-3 RM-5 RS-3 RT-4 RM-5 RM-5 RM-5 RT-4 RM-5 RT-4 RM-5 RT-4 RM-5 RM-5 RM-5 RM-5 RM-5 RM-5 RM-5 RM-5 | 3 GRAND BOULEVARD 3 GRAND BOULEVARD 3 GRAND BOULEVARD 3 ENGLEWOOD 3 WASHINGTON PARK 3 FULLER PARK 3 GRAND BOULEVARD 3 DOUGLAS 3 FULLER PARK 3 FULLER PARK 3 GRAND BOULEVARD 3 GRAND BOULEVARD 3 GRAND BOULEVARD 3 GRAND BOULEVARD 3 WASHINGTON PARK 3 WASHINGTON PARK 3 WASHINGTON PARK 3 FULLER PARK 3 WASHINGTON PARK 3 GRAND BOULEVARD 3 GRAND BOULEVARD 3 GRAND BOULEVARD 3 GRAND BOULEVARD 3 FULLER PARK 3 WASHINGTON PARK | Partially Verified Partially Verified Unverified | |
| 20-03-123-018-0000 20-03-03-019-0000 20-16-206-054-0000 20-16-206-054-0000 20-04-201-017-0000 20-03-104-006-0000 20-03-407-037-0000 17-34-306-032-0000 17-34-306-033-0000 17-34-306-033-0000 17-34-306-033-0000 17-34-306-033-0000 17-34-306-033-0000 17-34-306-039-0000 20-04-403-005-0000 20-04-403-005-0000 20-04-403-005-0000 20-01-121-005-0000 20-10-121-018-0000 20-10-121-018-0000 20-10-306-007-0000 20-10-306-007-0000 20-10-306-007-0000 20-10-306-007-0000 20-10-306-007-0000 20-10-306-007-0000 20-10-306-007-0000 20-10-306-007-0000 20-10-306-007-0000 20-10-306-007-0000 20-10-306-007-0000 20-10-306-007-0000 20-10-306-007-0000 20-10-306-007-0000 20-10-306-007-0000 20-10-306-007-0000 20-10-306-008-0000 20-10-306-008-0000 20-10-305-008-0000 20-10-305-008-0000 20-10-305-008-0000 20-10-305-008-0000 20-10-305-008-0000 20-10-305-008-0000 20-10-305-008-0000 20-10-316-030-0000 20-10-316-030-0000 20-10-316-030-0000 20-10-316-030-0000 20-03-316-030-0000 20-03-316-030-0000 20-03-314-018-0000 20-03-314-018-0000 20-03-314-018-0000 20-03-314-018-0000 20-03-314-018-0000 20-03-314-018-0000 20-03-314-018-0000 20-03-314-018-0000 20-03-314-018-0000 20-03-314-018-0000 20-03-314-018-0000 20-03-314-018-0000 | 4247 S CALUMET AVE 4322 S PRAIRIE AVE 344 W 56TH PL 526 S LAFAYETTE AVE 3940 S WELLS ST 307 E PERSHING RD 4436 S VINCENNES AVE 29 E 36TH PL 3656 S WABASH AVE 3660 S WABASH AVE 3660 S WABASH AVE 10 E 37TH ST 3651 S INDIANA AVE 215 W 43RD ST 4319 S WELLS ST 542 E 44TH PL 4734 S PRINCETON AVE 209 E 50TH ST 5037 S INDIANA AVE 5131 S CALUMET AVE 5131 S WABASH AVE 315 W 48TH PL 5011 S SHIELDS AVE 4810 S WABASH AVE 315 E 49TH ST 5135 WABASH AVE 5168 S MICHIGAN AVE 519 E GARFIELD BLVD 5415 SINDIANA AVE 519 E GARFIELD BLVD 5415 INDIANA AVE 519 F GARFIELD BLVD 5415 S PRAIRIE AVE 5131 S PRAIRIE AVE 5131 S PRAIRIE AVE 5131 S PRAIRIE AVE 5143 S PRAIRIE AVE 5143 S PRAIRIE AVE 5143 S PRAIRIE AVE 5145 S PRAIRIE AVE 5151 S WABASH AVE 5151 S WABASH AVE 5165 S WELLS ST 5021 S WABASH AVE 5165 S WELLS ST 5021 S WABASH AVE 5165 S WELLS ST 5021 S WABASH AVE 5175 PRAIRIE AVE 5175 S PRAIRIE AVE | Owned by City | RM-5 RM-5 RS-3 RS-3 RS-3 RS-3 RM-5 RM-5 RM-5 RM-5 RM-5 RM-5 RM-5 RM-5 | 3 GRAND BOULEVARD 3 GRAND BOULEVARD 3 ENGLEWOOD 3 WASHINGTON PARK 3 FULLER PARK 3 GRAND BOULEVARD 3 GRAND BOULEVARD 3 GRAND BOULEVARD 3 DOUGLAS 3 FULLER PARK 3 GRAND BOULEVARD 3 WASHINGTON PARK 3 WASHINGTON PARK 3 FULLER PARK 3 FULLER PARK 3 FULLER PARK 3 GRAND BOULEVARD 3 WASHINGTON PARK 3 GRAND BOULEVARD 3 FULLER PARK 3 GRAND BOULEVARD | Partially Verified Partially Verified Unverified Unveri | |
| 20-03-123-018-0000 20-03-03-018-0000 20-16-206-054-0000 20-16-206-054-0000 20-03-104-006-0000 20-03-104-006-0000 20-03-407-037-0000 17-34-306-032-0000 17-34-306-033-0000 17-34-306-033-0000 17-34-306-038-0000 17-34-306-038-0000 17-34-306-038-0000 17-34-306-046-0000 17-34-309-044-0000 20-04-403-008-0000 20-04-403-008-0000 20-04-10-108-0000 20-10-121-018-0000 20-10-121-018-0000 20-10-306-007-0000 20-10-306-007-0000 20-10-306-007-0000 20-10-306-007-0000 20-10-306-007-0000 20-10-306-007-0000 20-10-306-007-0000 20-10-306-007-0000 20-10-306-007-0000 20-10-306-007-0000 20-10-308-007-0000 20-10-308-008-0000 20-10-308-008-0000 20-10-308-008-0000 20-10-308-008-0000 20-10-308-008-0000 20-10-308-008-0000 20-10-308-008-0000 20-10-308-008-0000 20-10-308-008-0000 20-10-308-008-0000 20-10-308-008-0000 20-10-308-008-0000 20-10-308-008-0000 20-10-308-008-0000 20-10-308-008-0000 20-10-308-008-0000 20-10-308-008-0000 20-10-308-008-0000 20-10-308-008-0000 20-10-308-008-0000 20-10-308-008-0000 20-10-308-008-0000 20-10-308-008-0000 20-10-308-008-0000 20-10-308-008-0000 20-10-308-008-0000 20-10-308-008-0000 20-10-308-008-0000 20-10-308-008-0000 20-10-308-008-0000 20-10-308-008-0000 20-10-308-008-0000 20-10-308-008-0000 20-10-308-008-0000 20-10-308-008-0000 20-10-308-008-0000 20-10-308-008-0000 20-10-308-008-0000 20-10-308-008-0000 20-10-308-008-0000 20-10-308-008-0000 20-10-308-008-0000 20-10-308-008-0000 20-10-308-008-0000 20-10-308-008-0000 20-10-308-008-0000 20-10-308-008-0000 20-10-308-008-0000 20-10-308-008-0000 20-10-308-008-0000 20-10-308-008-0000 20-10-308-008-0000 20-10-308-008-0000 20-10-308-008-0000 20-10-308-008-0000 20-10-308-008-0000 20-10-308-008-0000 20-10-308-008-0000 20-10-308-008-0000 20-10-308-008-0000 20-10-308-008-0000 20-10-308-008-0000 20-10-308-008-0000 20-10-308-008-0000 20-10-308-008-0000 20-10-308-008-0000 20-10-308-008-0000 20-10-308-008-0000 20-10-308-008-0000 20-10-308-008-0000 20-10-308-008-0000 20-10-308-008-0000 20-10-308-008-0000 20-10-308-008-0000 20-10-308-008-0000 20-10-308-008-0000 20-10-308-008-0 | 4247 S CALUMET AVE 4322 S PRAIRIE AVE 344 W 56TH PL 526 S LAFAYETTE AVE 3940 S WELLS ST 307 E PERSHING RD 4436 S VINCENNES AVE 29 E 36TH PL 3656 S WABASH AVE 3660 S WABASH AVE 3660 S WABASH AVE 3661 S WABASH AVE 10 E 37TH ST 3651 S INDIANA AVE 215 W 43RD ST 4319 S WELLS ST 542 E 44TH PL 4734 S PRINCETON AVE 209 E 50TH ST 5037 S INDIANA AVE 5131 S CALUMET AVE 5345 S TATE ST 4711 S CALUMET AVE 5345 S TATE ST 547 S WABASH AVE 350 W GARFIELD BLVD 5422 S MICHIGAN AVE 315 W 48TH PL 5011 S SHIELDS AVE 4810 S WABASH AVE 318 E 45TH ST 5213 S WABASH AVE 318 E 45TH ST 5213 S WABASH AVE 5135 S PRAIRIE AVE 5237 S PRAIRIE AVE 5237 S PRAIRIE AVE 5237 S PRAIRIE AVE 5231 S WABASH AVE 5133 PRAIRIE AVE 5231 S PRAIRIE AVE 5237 S PRAIRIE AVE 5231 S WABASH AVE 5133 PRAIRIE AVE 5231 S WELLS ST 5021 S WABASH AVE 4254 S WABASH AVE 4254 S WABASH AVE | Owned by City | RM-5 RM-5 RM-5 RS-3 RS-3 RS-3 RM-5 RM-5 RM-5 RM-5 RM-5 RM-5 RM-5 B3-1 RS-3 RT-4 RS-3 RM-5 B3-1 RS-3 RT-4 RS-3 RM-5 RM-5 RM-5 RM-5 RM-5 RM-5 RM-5 RM-5 | 3 GRAND BOULEVARD 3 GRAND BOULEVARD 3 ENGLEWOOD 3 WASHINGTON PARK 3 FULLER PARK 3 GRAND BOULEVARD 3 GRAND BOULEVARD 3 DOUGLAS 3 FULLER PARK 3 GRAND BOULEVARD 3 GRAND BOULEVARD 3 GRAND BOULEVARD 3 WASHINGTON PARK 3 WASHINGTON PARK 3 WASHINGTON PARK 3 FULLER PARK 3 GRAND BOULEVARD 3 GRAND BOULEVARD 3 GRAND BOULEVARD 3 GRAND BOULEVARD 3 WASHINGTON PARK 4 WASHINGTON PARK 5 FULLER PARK 5 WASHINGTON PARK 6 WASHINGTON PARK 7 WASHINGTON PARK 7 WASHINGTON PARK 8 WASHINGTON PARK 9 WASHINGTON PARK 9 WASHINGTON PARK 10 WASHINGTON PARK 10 WASHINGTON PARK 10 WASHINGTON PARK 11 WASHINGTON PARK 12 WASHINGTON PARK 13 WASHINGTON PARK 14 GRAND BOULEVARD 15 GRAND BOULEVARD 16 GRAND BOULEVARD 17 GRAND BOULEVARD 18 GRAND BOULEVARD 28 GRAND BOULEVARD 3 GRAND BOULEVARD | Partially Verified Partially Verified Unverified Unveri | 1/21/1970 |
| 20-03-123-018-0000 20-03-03-019-0000 20-16-206-054-0000 20-16-206-054-0000 20-04-201-017-0000 20-03-104-006-0000 20-03-407-037-0000 17-34-306-032-0000 17-34-306-033-0000 17-34-306-033-0000 17-34-306-033-0000 17-34-306-033-0000 17-34-306-033-0000 17-34-306-039-0000 20-04-403-005-0000 20-04-403-005-0000 20-04-403-005-0000 20-01-121-005-0000 20-10-121-018-0000 20-10-121-018-0000 20-10-306-007-0000 20-10-306-007-0000 20-10-306-007-0000 20-10-306-007-0000 20-10-306-007-0000 20-10-306-007-0000 20-10-306-007-0000 20-10-306-007-0000 20-10-306-007-0000 20-10-306-007-0000 20-10-306-007-0000 20-10-306-007-0000 20-10-306-007-0000 20-10-306-007-0000 20-10-306-007-0000 20-10-306-007-0000 20-10-306-008-0000 20-10-306-008-0000 20-10-305-008-0000 20-10-305-008-0000 20-10-305-008-0000 20-10-305-008-0000 20-10-305-008-0000 20-10-305-008-0000 20-10-305-008-0000 20-10-316-030-0000 20-10-316-030-0000 20-10-316-030-0000 20-10-316-030-0000 20-03-316-030-0000 20-03-316-030-0000 20-03-314-018-0000 20-03-314-018-0000 20-03-314-018-0000 20-03-314-018-0000 20-03-314-018-0000 20-03-314-018-0000 20-03-314-018-0000 20-03-314-018-0000 20-03-314-018-0000 20-03-314-018-0000 20-03-314-018-0000 20-03-314-018-0000 | 4247 S CALUMET AVE 4322 S PRAIRIE AVE 344 W 56TH PL 526 S LAFAYETTE AVE 3940 S WELLS ST 307 E PERSHING RD 4436 S VINCENNES AVE 29 E 36TH PL 3656 S WABASH AVE 3660 S WABASH AVE 3660 S WABASH AVE 10 E 37TH ST 3651 S INDIANA AVE 215 W 43RD ST 4319 S WELLS ST 542 E 44TH PL 4734 S PRINCETON AVE 209 E 50TH ST 5037 S INDIANA AVE 5131 S CALUMET AVE 5131 S WABASH AVE 315 W 48TH PL 5011 S SHIELDS AVE 4810 S WABASH AVE 315 E 49TH ST 5135 WABASH AVE 5168 S MICHIGAN AVE 519 E GARFIELD BLVD 5415 SINDIANA AVE 519 E GARFIELD BLVD 5415 INDIANA AVE 519 F GARFIELD BLVD 5415 S PRAIRIE AVE 5131 S PRAIRIE AVE 5131 S PRAIRIE AVE 5131 S PRAIRIE AVE 5143 S PRAIRIE AVE 5143 S PRAIRIE AVE 5143 S PRAIRIE AVE 5145 S PRAIRIE AVE 5151 S WABASH AVE 5151 S WABASH AVE 5165 S WELLS ST 5021 S WABASH AVE 5165 S WELLS ST 5021 S WABASH AVE 5165 S WELLS ST 5021 S WABASH AVE 5175 PRAIRIE AVE 5175 S PRAIRIE AVE | Owned by City | RM-5 RM-5 RS-3 RS-3 RS-3 RS-3 RM-5 RM-5 RM-5 RM-5 RM-5 RM-5 RM-5 RM-5 | 3 GRAND BOULEVARD 3 GRAND BOULEVARD 3 ENGLEWOOD 3 WASHINGTON PARK 3 FULLER PARK 3 GRAND BOULEVARD 3 GRAND BOULEVARD 3 GRAND BOULEVARD 3 DOUGLAS 3 FULLER PARK 3 GRAND BOULEVARD 3 WASHINGTON PARK 3 WASHINGTON PARK 3 FULLER PARK 3 FULLER PARK 3 FULLER PARK 3 GRAND BOULEVARD 3 WASHINGTON PARK 3 GRAND BOULEVARD 3 FULLER PARK 3 GRAND BOULEVARD | Partially Verified Partially Verified Unverified Unveri | |

| 20-09-219-047-0000 | 238 W 51ST ST | Owned by City - | B1-1 | 3 FULLER PARK | Verified | 1/22/2001 - |
|----------------------------------------------------------------------------------------------------------------------------------------------------------------------------------------------------------------------------------------------------------------------------------------------------------------------------------------------------------------------------------------------------------------------------------------------------------------------------------------------------------------------------------------------------------------------------------------------------------------------------------------------------------------------------------------------------------------------------------------------------------------------------------------------------------------------------------------------------------------------------------------------------------------------------------------------------------------------------------------------------------------------------------------------------------------------------------------------------------------------------------------------------------------------------------------------------------------------------------------------------------------------------------------------------------------------------------------------------------------------------------------------------------------------------------------------------------------------------------------------------------------------------------------------------------------------------------------------------------------------------------------------------------------------------------------------------------------------------------------------------------------------------------------------------------------------------------------------------------------------------------------------------------------------------------------------------------------------------------------------------------------------------------------------------------------------------------------------|--------------------------------------------------------------------------------------------------------------------------------------------------------------------------------------------------------------------------------------------------------------------------------------------------------------------------------------------------------------------------------------------------------------------------------------------------------------------------------------------------------------------------------------------------------------------------------------------------------------------------------------------------------------------------------------------------------------------------------------------------------------------------------------------------------------------------------------------------------------------------------------------------------------------------------------------------------------------------------------------------------------------------------------------------------------------------------------------------------------------------------------------------------------------------------------------------------------------------------------------------------------------------------------------------------------------------------------------------------------------------------------------------------------------------------------------------------------------------------------------------------------------------------------------------------------------------------------------------------------------------------------------------------------------------------------------------------------------------------------------------------------------------------------------------------------------------------------------------------------------------------------------------------------------------------------------------------------------------------------------------------------------------------------------------------------------------------------------------------------------------------|--------------------------------------------------------------------------------------------------------------------------------------------------------------------------------------------------------------------------------------------------------------------------------------------------------------------------------------------------------------------------------------------------------------------------------------------------------------------------------------------------------------------------------------------------------------------------------------------------------------------------------------------------------------------------------------------------------------------------------------------------------------------------------------------------------------------------------------------------------------------------------------------------------------------------------------------------------------------------------------------------------------------------------------------------------------------------------------------------------------------------------------------------------------------------------------------------------------------------------------------------------------------------------------------------------------------------------------------------------------------------------------------------------------------------------------------------------------------------------------------------------------------------------------------------------------------------------------------------------------------------------------------------------------------------------------------------------------------------------------------------------------------------------------------------------------------------------------------------------------------------------------------------------------------------------------------------------------------------------------------------------------------------------------------------------------------------------------------------------------------------------|-------------------------------------------------------------------------------------------------------------------------------------------------|--------------------------------------------------------------------------------------------------------------------------------------------------------------------------------------------------------------------------------------------------------------------------------------------------------------------------------------------------------------------------------------------------------------------------------------------------------------------------------------------------------------------------------------------------------------------------------------------------------------------------------------------------------------------------------------------------------------------------------------------------------------------------------------------------------------------------------------------------------------------------------------------------------------------------------------------------------------------------------------------------------------------------------------------------------------------------------------------------------------------------------------------------------------------------------------------------------------------------------------------------------------------------------------------------------------------------------------------------------------------------------------------------------------------------------------------------------------------------------------------------------------------------------------------------------------------------------------------------------------------------------------------------------------------------------------------------------------------------------------------------------------------------------------------------------------------------------------------------------------------------------------------------------------------------------------------------------------------------------------------------------------------------------------------------------------------------------------------------------------------------------|--------------------------------------------------------------------------------------------------------------------------------------------------------------------------------------------------------------------------------------------------------------------------------------------------------------------------------------------------------------------------------------------------------------------------------------------------------------------------------------------------------------------------------------------------------------------------------------------------------------------------------------------------------------------------------------------------------------------------------------------------------------------------------------------------------------------------------------------------------------------------------------------------------------------------------------------------------------------------------------------------------------------------------------------------------------------------------------------------------------------------------------------------------------------------------------------------------------------------------------------------------------------------------------------------------------------------------------------------------------------------------------------------------------------------------------------------------------------------------------------------------------------------------------------------------------------------------------------------------------------------------------------------------------------------------------------------------------------------------------------------------------------------------------------------------------------------------------------------------------------------------------------------------------------------------------------------------------------------------------------------------------------------------------------------------------------------------------------------------------------------------|---------------------------------------------------------|
| 20-10-101-001-0000 | 45 E 47TH ST | Owned by City - | | 3 GRAND BOULEVARD | Verified | 8/11/1977 - |
| 20-16-201-073-0000 | 5626 S PRINCETON AVE | Owned by City - | RS-3 | 3 ENGLEWOOD | Unverified - | 4/24/4005 |
| 20-03-305-034-0000 20-03-408-002-0000 | 4348 S DR MARTIN LUTHER KING JR DR 4411 S VINCENNES AVE | Owned by City - | | 3 GRAND BOULEVARD 3 GRAND BOULEVARD | Verified Verified | 1/24/1995 - |
| | | Owned by City - Owned by City - | | | | 8/23/1982 - 2/2/2001 - |
| 20-10-301-042-0000 20-03-422-004-0000 | 5138 S MICHIGAN AVE 417 E 46TH PL | Owned by City - Owned by City - | RM-5 RM-5 | 3 WASHINGTON PARK 3 GRAND BOULEVARD | Verified Verified | 6/18/1985 - |
| 20-03-422-004-0000 | 4466 S PRINCETON AVE | | RS-3 | 3 FULLER PARK | Verified | 11/1/1996 - |
| 20-04-415-032-0000 | 5611 S WENTWORTH AVE | Owned by City - | B3-1 | 3 ENGLEWOOD | Unverified - | 11/1/1990 - |
| | 5649 S WENTWORTH AVE | Owned by City - Owned by City - | | 3 ENGLEWOOD | Unverified - | - |
| 20-16-204-030-0000 20-03-501-013-6002 | 201 E 40TH ST | Owned by City - Owned by City - | B3-1 RM-5 | 3 GRAND BOULEVARD | Verified - | 9/3/1986 - |
| 20-03-301-013-6002 | 4365 S SHIELDS AVE | Owned by City - | RS-3 | 3 FULLER PARK | Unverified - | 9/3/1960 - |
| 20-04-443-031-0000 | 134 W SWANN ST | Owned by City - | RS-3 | 3 FULLER PARK | Unverified - | - |
| 17-34-321-019-0000 | 23 E 38TH ST | Owned by City - | | 3 DOUGLAS | Unverified - | - |
| 20-03-222-018-0000 | 441 E 42ND PL | Owned by City - | RM-5 | 3 GRAND BOULEVARD | Unverified - | - |
| 17-34-306-024-0000 | 33 E 36TH PL | Owned by City - | RM-5 | 3 DOUGLAS | Unverified - | |
| 17-34-306-038-0000 | 3664 S WABASH AVE | Owned by City - | RM-5 | 3 DOUGLAS | Unverified - | |
| 20-03-212-038-0000 | 444 E BOWEN AVE | Owned by City - | | 3 GRAND BOULEVARD | Unverified - | |
| 17-34-309-045-0000 | 3653 S INDIANA AVE | Owned by City - | RM-5 | 3 DOUGLAS | Unverified - | |
| 20-04-403-007-0000 | 4317 S WELLS ST | Owned by City - | RS-3 | 3 FULLER PARK | Unverified - | |
| 20-09-201-039-0000 | 4821 S SHIELDS AVE | Owned by City - | RS-3 | 3 FULLER PARK | Unverified - | |
| 20-09-201-045-0000 | 4726 S PRINCETON AVE | Owned by City - | | 3 FULLER PARK | Unverified - | _ |
| 20-10-123-017-0000 | 5000 S DR MARTIN LUTHER KING JR DR | Owned by City - | B3-3 | 3 GRAND BOULEVARD | Unverified - | _ |
| 20-10-123-021-0000 | 5026 S DR MARTIN LUTHER KING JR DR | Owned by City - | RS-1 | 3 GRAND BOULEVARD | Unverified - | _ |
| 20-10-201-012-0000 | 4732 S FORRESTVILLE AVE | Owned by City - | RM-5 | 3 GRAND BOULEVARD | Unverified - | _ |
| 20-10-116-002-0000 | 4905 S PRAIRIE AVE | Owned by City - | RM-5 | 3 GRAND BOULEVARD | Unverified - | _ |
| 20-10-116-023-0000 | 4932 S CALUMET AVE | Owned by City - | | 3 GRAND BOULEVARD | Unverified - | _ |
| 20-10-121-009-0000 | 217 E 50TH ST | Owned by City - | RM-5 | 3 GRAND BOULEVARD | Unverified - | _ |
| 20-10-104-014-0000 | 310 E 48TH ST | Owned by City - | RM-5 | 3 GRAND BOULEVARD | Unverified - | _ |
| 20-09-303-008-0000 | 5115 S LOWE AVE | Owned by City - | | 3 NEW CITY | Unverified - | _ |
| 20-10-305-058-0000 | 5216 S CALUMET AVE | Owned by City - | | 3 WASHINGTON PARK | Unverified - | _ |
| 20-10-306-017-0000 | 5159 S CALUMET AVE | Owned by City - | RM-5 | 3 WASHINGTON PARK | Unverified - | _ |
| 20-10-105-003-0000 | 4755 S CALUMET AVE | Owned by City - | B3-3 | 3 GRAND BOULEVARD | Unverified - | |
| 20-09-408-017-0000 | 5206 S PRINCETON AVE | Owned by City - | | 3 FULLER PARK | Unverified - | |
| 20-09-410-037-0000 | 5236 S WELLS ST | Owned by City - | | 3 FULLER PARK | Unverified - | |
| 20-09-416-020-0000 | 5363 S SHIELDS AVE | Owned by City - | RS-3 | 3 FULLER PARK | Unverified - | - |
| 20-10-309-021-0000 | 5403 S WABASH AVE | | RT-4 | 3 WASHINGTON PARK | Unverified - | - |
| 20-10-303-021-0000 | | Owned by City - | RT-4 | 3 GRAND BOULEVARD | | - |
| | 4909 S WABASH AVE | Owned by City - Owned by City - | | 3 FULLER PARK | Unverified - | - |
| 20-09-218-002-0000 | 5001 S SHIELDS AVE | | | 3 FULLER PARK | Unverified - | - |
| 20-09-218-040-0000 | 322 W 51ST ST | Owned by City - | RS-3 | | Unverified - | - |
| 20-10-111-010-0000 | 4845 S CALUMET AVE | Owned by City - | RM-5 | 3 GRAND BOULEVARD | Unverified - | - |
| 20-09-310-023-0000 | 5257 S UNION AVE | Owned by City - | RS-3 | 3 NEW CITY | Unverified - | - |
| 20-09-219-008-0000 | 5021 S PRINCETON AVE | Owned by City - | | 3 FULLER PARK | Unverified - | - |
| 20-10-312-008-0000 | 5325 S PRAIRIE AVE | Owned by City - | RM-5 | 3 WASHINGTON PARK | Unverified - | - |
| 20-10-302-002-0000 | 5113 S MICHIGAN AVE | Owned by City - | B3-3 | 3 WASHINGTON PARK | Unverified - | - |
| 20-10-313-013-0000 | 5316 S DR MARTIN LUTHER KING JR DR | Owned by City - | RM-5 | 3 WASHINGTON PARK | Unverified - | - |
| 20-10-303-013-0000 | 5220 S INDIANA AVE | Owned by City - | | 3 WASHINGTON PARK | Unverified - | - |
| 20-10-102-006-0000 | 4731 S MICHIGAN AVE | Owned by City - | | 3 GRAND BOULEVARD | Unverified - | - |
| 20-10-304-028-0000 | 5227 S INDIANA AVE | Owned by City - | - RM-5 | 3 WASHINGTON PARK | | |
| | | | | | Unverified - | 40/0/4000 |
| 20-03-421-020-0000 | 434 E 46TH PL | Owned by City - | RM-5 | 3 GRAND BOULEVARD | Partially Verified | 12/2/1996 - |
| 20-03-316-019-0000 | 4516 S CALUMET AVE | Owned by City - | RM-5 RM-5 | 3 GRAND BOULEVARD 3 GRAND BOULEVARD | Partially Verified Unverified - | 12/2/1996 - |
| 20-03-316-019-0000 20-03-121-025-0000 | 4516 S CALUMET AVE 4218 S PRAIRIE AVE | Owned by City - Owned by City - | RM-5 RM-5 RM-5 | 3 GRAND BOULEVARD 3 GRAND BOULEVARD 3 GRAND BOULEVARD | Partially Verified Unverified - Unverified - | 12/2/1996 - - - |
| 20-03-316-019-0000 20-03-121-025-0000 20-03-323-010-0000 | 4516 S CALUMET AVE 4218 S PRAIRIE AVE 4643 S CALUMET AVE | Owned by City - Owned by City - Owned by City - | RM-5 RM-5 RM-5 RM-5 | 3 GRAND BOULEVARD 3 GRAND BOULEVARD 3 GRAND BOULEVARD 3 GRAND BOULEVARD | Partially Verified Unverified - Unverified - Unverified - | - - - |
| 20-03-316-019-0000 20-03-121-025-0000 20-03-323-010-0000 20-04-206-040-0000 | 4516 S CALUMET AVE 4218 S PRAIRIE AVE 4643 S CALUMET AVE 3935 S DEARBORN ST | Owned by City - Owned by City - Owned by City - Owned by City - | RM-5 RM-5 RM-5 RM-5 PD 1143 | 3 GRAND BOULEVARD 3 GRAND BOULEVARD 3 GRAND BOULEVARD 3 GRAND BOULEVARD 3 GRAND BOULEVARD | Partially Verified Unverified - Unverified - Unverified - Verified | 12/2/1996 - - - - - - 4/2/2004 - |
| 20-03-316-019-0000 20-03-121-025-0000 20-03-323-010-0000 20-04-206-040-0000 20-04-222-018-0000 | 4516 S CALUMET AVE 4218 S PRAIRIE AVE 4643 S CALUMET AVE 3935 S DEARBORN ST 4215 S PRINCETON AVE | Owned by City - | RM-5 RM-5 RM-5 RM-5 RM-5 PD 1143 | 3 GRAND BOULEVARD 3 FULLER PARK | Partially Verified Unverified - Unverified - Unverified - Verified - Unverified - | - - - |
| 20-03-316-019-0000 20-03-121-025-0000 20-03-323-010-0000 20-04-206-040-0000 20-04-222-018-0000 20-03-122-036-0000 | 4516 S CALUMET AVE 4218 S PRAIRIE AVE 4643 S CALUMET AVE 3935 S DEARBORN ST 4215 S PRINCETON AVE 4228 S CALUMET AVE | Owned by City | RM-5 RM-5 RM-5 RM-5 PD 1143 RS-3 RM-5 | 3 GRAND BOULEVARD 3 FULLER PARK 3 GRAND BOULEVARD | Partially Verified Unverified - Unverified - Verified - Unverified - Unverified - Unverified - | - - - |
| 20-03-316-019-0000 20-03-121-025-0000 20-03-323-010-0000 20-04-206-040-0000 20-04-222-018-0000 20-03-122-036-0000 20-03-308-011-0000 | 4516 S CALUMET AVE 4218 5 PRAIRIE AVE 4643 5 CALUMET AVE 3935 S DEARBORN ST 4215 5 PRINCETON AVE 4228 5 CALUMET AVE 4441 S MICHIGAN AVE | Owned by City - | RM-5 RM-5 RM-5 RM-5 PD 1143 RS-3 RM-5 RM-5 | 3 GRAND BOULEVARD 3 FULLER PARK 3 GRAND BOULEVARD 3 GRAND BOULEVARD 3 GRAND BOULEVARD | Partially Verified Unverified - Unverified - Verified - Verified - Unverified - Unverified - Unverified - Unverified - | - - - |
| 20-03-316-019-0000 20-03-121-025-0000 20-03-323-010-0000 20-04-226-040-0000 20-04-222-018-0000 20-03-122-036-0000 20-03-308-011-0000 20-03-313-009-0000 | 4516 S CALUMET AVE 4218 5 PRAIRIE AVE 4643 S CALUMET AVE 3935 S DEARBORN ST 4215 S PRINCETON AVE 4228 S CALUMET AVE 4441 S MICHIGAN AVE 4525 S WABASH AVE | Owned by City - | RM-5 RM-5 RM-5 RM-5 PD 1143 RS-3 RM-5 RM-5 | 3 GRAND BOULEVARD 5 FULLER PARK 3 GRAND BOULEVARD 3 GRAND BOULEVARD 3 GRAND BOULEVARD 3 GRAND BOULEVARD | Partially Verified Unverified - Unverified - Unverified - Verified Unverified - | - - - |
| 20-03-316-019-0000 20-03-121-025-0000 20-03-323-010-0000 20-04-206-040-0000 20-03-122-036-0000 20-03-308-011-0000 20-03-313-009-0000 20-03-418-008-0000 | 4516 S CALUMET AVE 4218 S PRAIRIE AVE 4643 S CALUMET AVE 3935 S DEARBORN ST 4215 S PRINCETON AVE 4228 S CALUMET AVE 4441 S MICHIGAN AVE 4525 S WABASH AVE 621 E 45TH ST | Owned by City | RM-5 RM-5 RM-5 RM-5 PD 1143 RS-3 RM-5 RM-5 RT-4 | 3 GRAND BOULEVARD | Partially Verified Unverified - Unverified - Unverified - Verified - Unverified - | - - - |
| 20-03-316-019-0000 20-03-121-025-0000 20-03-323-010-0000 20-04-206-040-0000 20-04-222-018-0000 20-03-308-011-0000 20-03-313-009-0000 20-03-313-009-0000 20-03-418-008-0000 20-03-422-018-0000 | 4516 S CALUMET AVE 4218 5 PRAIRIE AVE 4643 5 CALUMET AVE 3935 S DEARBORN ST 4215 5 PRINCETON AVE 4228 5 CALUMET AVE 4441 S MICHIGAN AVE 4525 S WABASH AVE 621E 4 STH ST 424 E 47TH ST | Owned by City | RM-5 RM-5 RM-5 PD 1143 RS-3 RM-5 RM-5 RM-5 RT-4 RT-4 | 3 GRAND BOULEVARD 3 FULLER PARK 3 GRAND BOULEVARD | Partially Verified Unverified - Unverified - Unverified - Verified - Unverified - | - - - |
| 20-03-316-019-0000 20-03-121-025-0000 20-03-123-010-0000 20-04-206-040-0000 20-04-222-018-0000 20-03-3122-036-0000 20-03-313-009-0000 20-03-418-008-0000 20-03-418-008-0000 20-03-418-008-0000 20-03-116-013-0000 | 4516 S CALUMET AVE 4218 5 PRAIRIE AVE 4643 S CALUMET AVE 3935 S DEARBORN ST 4215 5 PRINCETON AVE 4228 S CALUMET AVE 4441 S MICHIGAN AVE 4525 S WABASH AVE 621 E 45TH ST 4108 S CALUMET AVE | Owned by City | RM-5 RM-5 RM-5 PD 1143 RS-3 RM-5 RM-5 RT-4 RT-4 B3-3 RM-5 | 3 GRAND BOULEVARD | Partially Verified Unverified - Unverified - Unverified - Verified Unverified - Unverified | - - - |
| 20-03-316-019-0000 20-03-121-025-0000 20-03-123-010-0000 20-04-206-040-0000 20-04-222-018-0000 20-03-308-011-0000 20-03-318-009-0000 20-03-418-008-0000 20-03-418-008-0000 20-03-116-013-0000 20-03-118-034-0000 | 4516 S CALUMET AVE 4218 S PRAIRIE AVE 4643 S CALUMET AVE 3935 S DEARBORN ST 4215 S PRINCETON AVE 4228 S CALUMET AVE 4441 S MICHIGAN AVE 4525 S WABASH AVE 621 E 45TH ST 424 E 47TH ST 4108 S CALUMET AVE 4250 S WABASH AVE | Owned by City | RM-5 RM-5 RM-5 RM-5 RM-5 PD 1143 RS-3 RM-5 RM-5 RM-5 RM-5 RT-4 RT-4 RT-4 RT-4 RT-4 RT-4 | 3 GRAND BOULEVARD | Partially Verified Unverified - Unverified - Unverified - Verified - Unverified - | 4/2/2004 - - - - - - - - - - |
| 20-03-316-019-0000 20-03-121-025-0000 20-03-323-010-0000 20-04-206-040-0000 20-04-222-018-0000 20-03-308-011-0000 20-03-313-009-0000 20-03-313-009-0000 20-03-318-008-0000 20-03-416-018-0000 20-03-116-013-0000 20-03-116-013-0000 20-03-400-016-0000 | 4516 S CALUMET AVE 4218 5 PRAIRIE AVE 4643 5 CALUMET AVE 3935 S DEARBORN ST 4215 5 PRINCETON AVE 4228 5 CALUMET AVE 4441 S MICHIGAN AVE 4525 S WABASH AVE 621 E 45TH ST 424 E 47TH ST 4108 5 CALUMET AVE 4250 S WABASH AVE 5108 5 PRINCETON AVE | Owned by City | RM-5 RM-5 RM-5 PD 1143 RS-3 RM-5 RM-5 RT-4 RT-4 B3-3 RM-5 RM-5 RM-5 | 3 GRAND BOULEVARD 3 FULLER PARK | Partially Verified Unverified - Unverified - Unverified - Verified - Unverified - Partially Verified | 4/2/2004 |
| 20-03-316-019-0000 20-03-121-025-0000 20-03-123-010-0000 20-04-220-018-0000 20-03-122-036-0000 20-03-313-009-0000 20-03-313-009-0000 20-03-418-008-0000 20-03-116-013-0000 20-03-116-013-0000 20-03-116-013-0000 20-03-118-034-0000 20-03-118-034-0000 20-03-419-018-0000 | 4516 S CALUMET AVE 4218 5 PRAIRIE AVE 4643 S CALUMET AVE 3935 S DEARBORN ST 4215 5 PRINCETON AVE 4228 S CALUMET AVE 4441 5 MICHIGAN AVE 4525 S WABASH AVE 621 E 45TH ST 4108 S CALUMET AVE 4250 S WABASH AVE 5108 5 PRINCETON AVE 5310 S LA SALLE ST | Owned by City | RM-5 RM-5 RM-5 PD 1143 RS-3 RM-5 RM-5 RT-4 B3-3 RM-5 RT-4 RT-4 B3-3 RM-5 RM-5 | 3 GRAND BOULEVARD 3 FOLLER PARK 3 FULLER PARK | Partially Verified Unverified - Partially Verified Partially Verified | 4/2/2004 |
| 20-03-316-019-0000 20-03-121-025-0000 20-03-123-010-0000 20-04-206-040-0000 20-04-226-018-0000 20-03-308-011-0000 20-03-318-009-0000 20-03-418-008-0000 20-03-418-008-0000 20-03-116-013-0000 20-03-118-034-0000 20-03-118-034-0000 20-03-118-034-0000 20-03-419-018-0000 20-03-419-018-0000 | 4516 S CALUMET AVE 4218 S PRAIRIE AVE 4438 S CALUMET AVE 3935 S DEARBORN ST 4215 S PRINCETON AVE 4228 S CALUMET AVE 4441 S MICHIGAN AVE 4525 S WABASH AVE 621 E 45TH ST 424 E 47TH ST 4108 S CALUMET AVE 4250 S WABASH AVE 5108 S PRINCETON AVE 5310 S LA SALLE ST 424 E 45TH PL | Owned by City | RM-5 RM-5 RM-5 RM-5 RM-5 RM-5 RM-5 RM-5 | 3 GRAND BOULEVARD 3 FULLER PARK 3 GRAND BOULEVARD | Partially Verified Unverified - Unverified - Unverified - Verified - Unverified - Verified - Partially Verified Verified Verified | 4/2/2004 |
| 20-03-316-019-0000 20-03-121-025-0000 20-03-323-010-0000 20-04-206-040-0000 20-04-222-018-0000 20-03-308-011-0000 20-03-313-009-0000 20-03-313-009-0000 20-03-318-008-0000 20-03-422-018-0000 20-03-116-013-0000 20-03-109-1018-0000 20-09-419-018-0000 20-09-419-018-0000 20-09-202-027-0000 | 4516 S CALUMET AVE 4218 5 PRAIRIE AVE 4643 5 CALUMET AVE 3935 S DEARBORN ST 4215 5 PRINCETON AVE 4228 5 CALUMET AVE 4441 S MICHIGAN AVE 4525 S WABASH AVE 621 E 45TH ST 424 E 47TH ST 4108 5 CALUMET AVE 4250 S WABASH AVE 5108 S PRINCETON AVE 5310 S LA SALLE ST 424 E 46TH PL 4755 S PRINCETON AVE | Owned by City | RM-5 RM-5 RM-5 RM-5 PD 1143 RS-3 RM-5 RM-5 RT-4 RT-4 B3-3 RM-5 RM-5 RM-5 RM-5 RM-5 RM-5 RM-5 | 3 GRAND BOULEVARD 3 FULLER PARK 3 FULLER PARK 3 GRAND BOULEVARD 3 FULLER PARK 3 FULLER PARK 3 GRAND BOULEVARD 3 FRAND BOULEVARD | Partially Verified Unverified - Unverified - Unverified - Verified - Unverified - Verified - Partially Verified Verified Verified | 4/2/2004 |
| 20-03-316-019-0000 20-03-121-025-0000 20-03-123-010-0000 20-04-206-040-0000 20-04-222-018-0000 20-03-313-009-0000 20-03-313-009-0000 20-03-318-010-0000 20-03-116-013-0000 20-03-116-013-0000 20-03-118-034-0000 20-03-118-034-0000 20-03-116-013-0000 20-03-116-013-0000 20-03-116-013-0000 20-03-116-013-0000 20-03-116-013-0000 20-03-116-013-0000 20-03-116-013-0000 20-03-116-013-0000 20-03-116-013-0000 20-03-116-013-0000 20-03-03-03-03-03-03-03-03-03-03-03-03-03 | 4516 S CALUMET AVE 4218 5 PRAIRIE AVE 4643 S CALUMET AVE 3935 S DEARBORN ST 4215 5 PRINCETON AVE 4228 S CALUMET AVE 4441 S MICHIGAN AVE 4452 S WABASH AVE 621E 4 STH ST 4108 S CALUMET AVE 4250 S WABASH AVE 5108 5 PRINCETON AVE 5310 S LA SALLE ST 424 E 45TH B I 4755 S PRINCETON AVE 5310 S LA SALLE ST 426 E 45TH P I 4755 S PRINCETON AVE 5647 S WENTWORTH AVE | Owned by City | RM-5 RM-5 RM-5 PD 1143 RS-3 RM-5 RM-5 RT-4 RT-4 B3-3 RM-5 RM-5 RM-5 RM-5 RM-5 RM-5 RM-5 | 3 GRAND BOULEVARD 3 FOAND BOULEVARD 3 FOAND BOULEVARD 3 FULLER PARK 3 FULLER PARK 3 FULLER PARK 3 FULLER PARK 3 FOAND BOULEVARD | Partially Verified Unverified - Verified - | 4/2/2004 |
| 20-03-316-019-0000 20-03-121-025-0000 20-03-123-010-0000 20-04-206-040-0000 20-04-222-018-0000 20-03-308-011-0000 20-03-318-009-0000 20-03-318-008-0000 20-03-418-008-0000 20-03-418-008-0000 20-03-418-018-0000 20-03-418-018-0000 20-03-418-018-0000 20-03-419-018-0000 20-03-421-016-0000 20-03-421-016-0000 20-03-210-0000 20-03-210-0000 20-03-210-0000 20-03-210-0000 20-16-204-029-0000 20-16-205-033-0000 | 4516 S CALUMET AVE 4218 S PRAIRIE AVE 4438 S CALUMET AVE 3935 S DEARBORN ST 4215 S PRINCETON AVE 4228 S CALUMET AVE 4441 S MICHIGAN AVE 4525 S WABASH AVE 621 E 45TH ST 424 E 47TH ST 4108 S CALUMET AVE 4250 S WABASH AVE 5108 S PRINCETON AVE 5310 S LA SALLE ST 424 E 45TH DI 4755 S PRINCETON AVE 547 S WENTWORTH AVE 547 S WENTWORTH AVE 5548 S PERRY AVE | Owned by City | RM-5 RM-5 RM-5 RM-5 RM-5 RM-5 RM-5 RM-5 | 3 GRAND BOULEVARD 3 FULLER PARK 3 FULLER PARK 3 GRAND BOULEVARD 3 FULLER PARK | Partially Verified Unverified - Verified - Unverified - | 4/2/2004 |
| 20-03-316-019-0000 20-03-121-025-0000 20-03-323-010-0000 20-04-206-040-0000 20-04-222-018-0000 20-03-308-011-0000 20-03-313-009-0000 20-03-313-009-0000 20-03-318-008-0000 20-03-422-018-0000 20-03-418-018-0000 20-03-116-013-0000 20-03-116-013-0000 20-03-116-013-0000 20-03-116-013-0000 20-03-116-013-0000 20-03-116-013-0000 20-03-116-013-0000 20-03-116-013-0000 20-03-212-016-0000 20-03-212-016-0000 20-16-204-029-0000 20-16-206-033-0000 20-16-206-055-0000 | 4516 S CALUMET AVE 4218 5 PRAIRIE AVE 4643 5 CALUMET AVE 3935 S DEARBORN ST 4215 5 PRINCETON AVE 4228 5 CALUMET AVE 4441 S MICHIGAN AVE 44525 S WABASH AVE 621 E 45TH ST 424 E 47TH ST 4108 5 CALUMET AVE 4250 S WABASH AVE 5108 S PRINCETON AVE 5310 S LA SALLE ST 424 E 46TH PL 4755 S PRINCETON AVE 5310 S LA SALLE ST 542 E 46TH PL 4755 S PRINCETON AVE 5647 S WENTWORTH AVE 5548 S PERRY AVE 5528 S LAFAYETTE AVE | Owned by City | RM-5 RM-5 RM-5 RM-5 RM-5 RM-5 RM-5 RM-5 | 3 GRAND BOULEVARD 4 GRAND BOULEVARD 5 GRAND BOULEVARD 5 FULLER PARK 5 FULLER PARK 5 GRAND BOULEVARD 5 FULLER PARK 6 GRAND BOULEVARD 7 GRAN | Partially Verified Unverified - Unverified - Verified - Unverified - Verified - Partially Verified Partially Verified Verified - Verified - Unverified - | 4/2/2004 |
| 20-03-316-019-0000 20-03-121-025-0000 20-03-123-010-0000 20-04-226-040-0000 20-04-226-018-0000 20-03-308-011-0000 20-03-308-011-0000 20-03-318-009-0000 20-03-418-008-0000 20-03-418-008-0000 20-03-118-034-0000 20-03-118-034-0000 20-03-118-034-0000 20-03-121-016-0000 20-03-121-016-0000 20-03-021-027-0000 20-16-205-033-0000 20-16-205-033-0000 20-16-206-055-0000 20-16-206-055-0000 | 4516 S CALUMET AVE 4218 S PRAIRIE AVE 4218 S PRAIRIE AVE 4043 S CALUMET AVE 3935 S DEARBORN ST 4215 S PRINCETON AVE 4228 S CALUMET AVE 4441 S MICHIGAN AVE 4525 S WABASH AVE 621 E 45TH ST 424 E 47TH ST 4108 S CALUMET AVE 4250 S WABASH AVE 5108 S PRINCETON AVE 5310 S LA SALLE ST 424 E 46TH PL 4755 S PRINCETON AVE 5548 S PERRY AVE 5548 S PERRY AVE 5548 S LAFAYETTE AVE | Owned by City | RM-5 RM-5 RM-5 RM-5 RM-5 RM-5 RM-5 RM-5 | 3 GRAND BOULEVARD 3 FORND BOULEVARD 3 FORND BOULEVARD 3 FULLER PARK 3 FULLER PARK 3 FULLER PARK 3 FULLER PARK 3 ENGLEWOOD 3 WASHINGTON PARK 3 WASHINGTON PARK | Partially Verified Unverified - Verified - Verified - Verified - Verified - Verified - Verified - Unverified - | 4/2/2004 |
| 20-03-316-019-0000 20-03-121-025-0000 20-03-121-025-0000 20-04-206-040-0000 20-04-222-018-0000 20-03-122-036-0000 20-03-308-011-0000 20-03-318-008-0000 20-03-418-008-0000 20-03-418-008-0000 20-03-418-018-0000 20-09-400-016-0000 20-09-400-016-0000 20-09-202-027-0000 20-16-206-055-0000 20-16-206-055-0000 20-16-206-055-0000 20-16-206-050-0000 | 4516 S CALUMET AVE 4218 S PRAIRIE AVE 4218 S PRAIRIE AVE 4393 S DEARBORN ST 4215 S PRINCETON AVE 4228 S CALUMET AVE 4241 S MICHIGAN AVE 4525 S WABASH AVE 621 E 45TH ST 424 E 47TH ST 4108 S CALUMET AVE 4250 S WABASH AVE 5108 S PRINCETON AVE 5310 S LA SALLE ST 424 E 45TH DI 4755 S PRINCETON AVE 5528 S PRINCETON AVE 5528 S PRINCETON AVE 5545 S LEFANYMORTH AVE 5548 S LEFANYETTE AVE 5546 S LAFANYETTE AVE 5565 S LAFANYETTE AVE | Owned by City | RM-5 RM-5 RM-5 RM-5 RM-5 RM-5 RM-5 RM-5 | 3 GRAND BOULEVARD 3 FULLER PARK 4 FULLER PARK 5 FULLER PARK 5 GRAND BOULEVARD 6 FULLER PARK 7 FULLER PARK 7 FULLER PARK 8 GRAND BOULEVARD 9 FULLER PARK 9 FULLER PARK 1 GRAND BOULEVARD 1 FULLER PARK 2 WASHINGTON PARK 3 WASHINGTON PARK 3 WASHINGTON PARK 3 WASHINGTON PARK | Partially Verified Unverified - Verified - Verified - Verified - Verified - Unverified - | 4/2/2004 |
| 20-03-316-019-0000 20-03-121-025-0000 20-03-323-010-0000 20-04-206-040-0000 20-04-222-018-0000 20-03-308-011-0000 20-03-313-009-0000 20-03-313-009-0000 20-03-313-009-0000 20-03-418-008-0000 20-03-422-018-0000 20-03-116-013-0000 20-03-116-013-0000 20-03-116-013-0000 20-03-116-013-0000 20-03-116-013-0000 20-03-116-013-0000 20-03-116-013-0000 20-03-116-013-0000 20-03-121-016-0000 20-03-212-016-0000 20-16-204-029-0000 20-16-206-055-0000 20-16-206-062-0000 20-16-207-034-0000 20-16-207-034-0000 | 4516 S CALUMET AVE 4218 5 PRAIRIE AVE 4643 5 CALUMET AVE 3935 S DEARBORN ST 4215 5 PRINCETON AVE 4228 5 CALUMET AVE 4441 S MICHIGAN AVE 4428 S CALUMET AVE 4441 S MICHIGAN AVE 4525 S WABASH AVE 621 E 45TH ST 424 E 47TH ST 4108 5 CALUMET AVE 4250 S WABASH AVE 5108 S PRINCETON AVE 5310 S LA SALLE ST 424 E 46TH PL 4755 S PRINCETON AVE 5340 S LA SALLE ST 5445 E 5467 S WENTWORTH AVE 5548 S PERRY AVE 5548 S LAFAYETTE AVE 5546 S LAFAYETTE AVE 5561 S LAFAYETTE AVE 5661 S LAFAYETTE AVE | Owned by City | RM-5 RM-5 RM-5 RM-5 PD 1143 RS-3 RM-5 RM-5 RM-5 RM-5 RM-5 RM-5 RM-4 RT-4 B3-3 RM-5 RM-5 RM-5 RM-5 RM-5 RM-5 RM-5 RM-5 | 3 GRAND BOULEVARD 4 GRAND BOULEVARD 5 GRAND BOULEVARD 5 GRAND BOULEVARD 7 FULLER PARK 7 FULLER PARK 7 FULLER PARK 7 FULLER PARK 8 ENGLEWOOD 7 WASHINGTON PARK 8 WASHINGTON PARK | Partially Verified Unverified - Unverified - Unverified - Verified Unverified - | 4/2/2004 |
| 20-03-316-019-0000 20-03-121-025-0000 20-03-123-010-0000 20-04-206-040-0000 20-04-226-018-0000 20-03-122-036-0000 20-03-308-011-0000 20-03-318-009-0000 20-03-418-008-0000 20-03-418-038-0000 20-03-118-034-0000 20-03-118-034-0000 20-03-118-034-0000 20-03-118-034-0000 20-03-108-034-034-034-034-034-034-034-034-034-034 | 4516 S CALUMET AVE 4218 S PRAIRIE AVE 4218 S PRAIRIE AVE 3935 S DEARBORN ST 4215 S PRINCETON AVE 4228 S CALUMET AVE 4241 S MICHIGAN AVE 4521 S WABASH AVE 6521 E 45TH ST 424 E 47TH ST 4210 S CALUMET AVE 4250 S WABASH AVE 5108 S PRINCETON AVE 5310 S LA SALLE ST 424 E 46TH PL 4755 S PRINCETON AVE 5547 S WENTWORTH AVE 5548 S PERRY AVE 5528 S LAFAYETTE AVE 5631 S LAFAYETTE AVE 5631 S LAFAYETTE AVE 5647 S LAFAYETTE AVE 5647 S LAFAYETTE AVE 5647 S LAFAYETTE AVE | Owned by City | RM-5 RM-5 RM-5 RM-5 RM-5 RM-5 RM-5 RM-5 | 3 GRAND BOULEVARD 4 GRAND BOULEVARD 5 GRAND BOULEVARD 5 GRAND BOULEVARD 5 GRAND BOULEVARD 6 GRAND BOULEVARD 7 GRAND BOUL | Partially Verified Unverified - Verified - Partially Verified - Verified - Verified - Unverified - | 4/2/2004 |
| 20-03-316-019-0000 20-03-121-025-0000 20-03-121-025-0000 20-04-206-040-0000 20-04-222-018-0000 20-03-122-036-0000 20-03-308-011-0000 20-03-318-008-0000 20-03-418-008-0000 20-03-418-008-0000 20-03-418-018-0000 20-09-419-018-0000 20-09-419-018-0000 20-09-419-018-0000 20-09-202-027-0000 20-16-205-033-0000 20-16-206-055-0000 20-16-206-035-0000 20-16-207-038-0000 20-16-207-038-0000 20-16-207-038-0000 20-16-207-038-0000 20-16-207-038-0000 20-16-207-038-0000 20-16-207-038-0000 20-16-207-038-0000 20-16-207-038-0000 20-16-207-038-0000 20-16-207-038-0000 20-16-207-038-0000 20-16-207-038-0000 20-16-207-038-0000 20-16-207-038-0000 20-16-207-038-0000 20-16-207-038-0000 20-16-207-038-0000 20-16-207-038-0000 | 4516 S CALUMET AVE 4218 5 PRAIRIE AVE 4431 S CALUMET AVE 3935 S DEARBORN ST 4215 5 PRINCETON AVE 4228 S CALUMET AVE 4241 S MICHIGAN AVE 4441 S MICHIGAN AVE 4525 S WABASH AVE 621 E 45TH ST 424 E 47TH ST 4108 S CALUMET AVE 4250 S WABASH AVE 5108 S PRINCETON AVE 5310 S LA SALLE ST 424 E 45TH PL 4755 S PRINCETON AVE 5545 S PRINCETON AVE 5545 S PRINCETON AVE 5548 S PERRY AVE 5548 S LAFAYETTE AVE 5546 S LAFAYETTE AVE 5647 S LAFAYETTE AVE | Owned by City | RM-5 RM-5 RM-5 RM-5 RM-5 RM-5 RM-5 RM-5 | 3 GRAND BOULEVARD 3 FULLER PARK 3 WASHINGTON PARK | Partially Verified Unverified - Verified - Verified - Unverified - | 4/2/2004 |
| 20-03-316-019-0000 20-03-121-025-0000 20-03-323-010-0000 20-04-206-040-0000 20-04-222-018-0000 20-03-308-011-0000 20-03-313-009-0000 20-03-313-009-0000 20-03-313-009-0000 20-03-418-008-0000 20-03-418-018-0000 20-03-419-018-0000 20-03-419-018-0000 20-03-03-018-008-0000 20-03-03-018-008-0000 20-03-03-03-018-0000 20-03-03-03-03-03-03-03-03-03-03-03-03-03 | 4516 S CALUMET AVE 4218 5 PRAIRIE AVE 4643 5 CALUMET AVE 3935 S DEARBORN ST 4215 5 PRINCETON AVE 4228 5 CALUMET AVE 4441 S MICHIGAN AVE 4428 S CALUMET AVE 4441 S MICHIGAN AVE 4525 S WABASH AVE 621 E 45TH ST 424 E 47TH ST 4108 5 CALUMET AVE 4250 S WABASH AVE 5108 S PRINCETON AVE 5310 S LA SALLE ST 424 E 46TH PL 4755 S PRINCETON AVE 5340 S LA SALLE ST 5465 S PRINCETON AVE 5547 S WENTWORTH AVE 5548 S PERRY AVE 5548 S PERRY AVE 5548 S LAFAYETTE AVE 5561 S LAFAYETTE AVE 5667 S LAFAYETTE AVE | Owned by City | RM-5 RM-5 RM-5 RM-5 PD 1143 RS-3 RM-5 RM-5 RM-5 RM-5 RT-4 RT-4 B3-3 RM-5 RM-5 RM-5 RM-5 RM-5 RM-5 RM-5 RM-5 | 3 GRAND BOULEVARD 4 GRAND BOULEVARD 5 GRAND BOULEVARD 5 GRAND BOULEVARD 6 GRAND BOULEVARD 7 GRAND BOULEVARD 7 GRAND BOULEVARD 7 FULLER PARK 7 FULLER PARK 7 FULLER PARK 8 FULLER PARK 9 FULLER PARK 9 FULLER PARK 1 FULLER PARK 1 STAND BOULEVARD 1 WASHINGTON PARK 1 WASHINGTON PARK 1 WASHINGTON PARK 2 WASHINGTON PARK 3 WASHINGTON PARK 3 WASHINGTON PARK 4 WASHINGTON PARK 5 WASHINGTON PARK 6 WASHINGTON PARK 6 WASHINGTON PARK 7 WASHINGTON PARK 8 WASHINGTON PARK 8 WASHINGTON PARK 9 WASHINGTON PARK 1 WASHINGTON PARK 1 WASHINGTON PARK 1 WASHINGTON PARK 2 WASHINGTON PARK 3 WASHINGTON PARK 3 WASHINGTON PARK 3 WASHINGTON PARK 4 WASHINGTON PARK 5 WASHINGTON PARK 6 WASHINGTON PARK 7 WASHINGTON PARK 8 WASHINGTON PARK 8 WASHINGTON PARK 9 WASHINGTON PARK | Partially Verified Unverified - Unverified - Unverified - Verified Unverified - Verified - Verified Verified Verified - Unverified - | 4/2/2004 |
| 20-03-316-019-0000 20-03-121-025-0000 20-04-206-040-0000 20-04-206-040-0000 20-04-222-018-0000 20-03-308-011-0000 20-03-318-009-0000 20-03-318-008-0000 20-03-422-018-0000 20-03-422-018-0000 20-03-418-038-0000 20-03-418-038-0000 20-03-118-034-0000 20-03-118-034-0000 20-03-118-034-0000 20-03-421-016-0000 20-03-421-016-0000 20-03-421-016-0000 20-03-421-016-0000 20-16-205-033-0000 20-16-205-033-0000 20-16-207-038-0000 20-16-207-038-0000 20-16-207-038-0000 20-16-207-038-0000 20-16-207-038-0000 20-16-207-038-0000 20-16-207-038-0000 20-16-207-038-0000 20-16-207-038-0000 20-16-207-038-0000 20-16-207-038-0000 20-16-207-038-0000 20-03-407-023-0000 | 4516 S CALUMET AVE 4218 S PRAIRIE AVE 4218 S PRAIRIE AVE 3935 S DEARBORN ST 4215 S PRINCETON AVE 4228 S CALUMET AVE 4241 S MICHIGAN AVE 4525 S WABASH AVE 621 E 45TH ST 424 E 47TH ST 420 S CALUMET AVE 4250 S WABASH AVE 5108 S PRINCETON AVE 5108 S PRINCETON AVE 5310 S LA SALLE ST 424 E 46TH PL 4755 S PRINCETON AVE 5547 S WENTWORTH AVE 5548 S PERRY AVE 5548 S LAFAVETTE AVE 5631 S LAFAVETTE AVE 5631 S LAFAVETTE AVE 5631 S LAFAVETTE AVE 5637 S LAFAVETTE AVE 5638 S LAFAVETTE AVE 5638 S LAFAVETTE AVE 5638 S LAFAVETTE AVE 5631 S LAFAVETTE AVE 5631 S LAFAVETTE AVE 5631 S LAFAVETTE AVE 5631 S LAFAVETTE AVE | Owned by City | RM-5 RM-5 RM-5 RM-5 RM-5 RM-5 RM-5 RM-5 | 3 GRAND BOULEVARD 4 GRAND BOULEVARD 5 GRAND BOULEVARD 5 GRAND BOULEVARD 6 GRAND BOULEVARD 7 FULLER PARK 7 FULLER PARK 8 FULLER PARK 9 FULLER PARK 9 FULLER PARK 1 FULLER PARK 1 WASHINGTON PARK 1 WASHINGTON PARK 1 WASHINGTON PARK 2 WASHINGTON PARK 3 WASHINGTON PARK 3 WASHINGTON PARK 3 WASHINGTON PARK 4 WASHINGTON PARK 5 WASHINGTON PARK 6 WASHINGTON PARK 7 WASHINGTON PARK 8 WASHINGTON PARK 9 GRAND BOULEVARD 9 GRAND BOULEVARD 9 GRAND BOULEVARD | Partially Verified Unverified - Verified - Partially Verified - Verified - Verified - Unverified - | 4/2/2004 |
| 20-03-316-019-0000 20-03-121-025-0000 20-03-121-025-0000 20-04-206-040-0000 20-04-222-018-0000 20-03-308-011-0000 20-03-313-009-0000 20-03-318-008-0000 20-03-418-008-0000 20-03-418-008-0000 20-03-418-018-0000 20-09-419-018-0000 20-09-419-018-0000 20-09-419-018-0000 20-09-202-027-0000 20-16-204-029-0000 20-16-204-029-0000 20-16-206-055-0000 20-16-207-034-0000 20-16-207-034-0000 20-16-207-034-0000 20-16-207-034-0000 20-16-207-034-0000 20-16-207-034-0000 20-16-207-034-0000 20-16-207-034-0000 20-16-207-034-0000 20-16-207-034-0000 20-16-207-034-0000 20-16-207-034-0000 20-13-34-303-017-0000 20-03-407-023-00000 20-03-407-023-00000 20-13-34-306-016-0000 | 4516 S CALUMET AVE 4218 5 PRAIRIE AVE 43935 S DEARBORN ST 4215 5 PRINCETON AVE 4228 S CALUMET AVE 4241 S PRAIRIE AVE 4441 S MICHIGAN AVE 4525 S WABASH AVE 621 E 45TH ST 424 E 47TH ST 4108 S CALUMET AVE 4350 S WABASH AVE 5108 S PRINCETON AVE 5310 S LA SALLE ST 424 E 46TH PL 4755 S PRINCETON AVE 5548 S PERRY AVE 5548 S LAFAYETTE AVE 5548 S LAFAYETTE AVE 5647 S LAFAYETTE 5 | Owned by City | RM-5 RM-5 RM-5 RM-5 RM-5 RM-5 RM-5 RM-5 | 3 GRAND BOULEVARD 3 FULLER PARK 3 FULLER PARK 3 FULLER PARK 3 FULLER PARK 3 WASHINGTON PARK 3 GRAND BOULEVARD 3 GRAND BOULEVARD 3 GRAND BOULEVARD 3 GRAND BOULEVARD | Partially Verified Unverified - Partially Verified - Verified - Verified - Unverified - | 4/2/2004 |
| 20-03-316-019-0000 20-03-121-025-0000 20-03-123-010-0000 20-04-206-040-0000 20-04-222-018-0000 20-03-308-011-0000 20-03-313-009-0000 20-03-313-009-0000 20-03-313-009-0000 20-03-418-008-0000 20-03-418-008-0000 20-03-419-018-0000 20-09-400-016-0000 20-09-400-016-0000 20-09-202-027-0000 20-16-204-029-0000 20-16-206-055-0000 20-16-206-055-0000 20-16-207-034-0000 20-16-207-034-0000 20-16-207-034-0000 20-16-207-034-0000 20-16-207-034-0000 20-16-207-034-0000 20-13-34-30-017-0000 20-3-407-023-0000 20-13-34-30-016-00000 17-34-309-049-0000 | 4516 S CALUMET AVE 4218 5 PRAIRIE AVE 4643 5 CALUMET AVE 3935 S DEARBORN ST 4215 5 PRINCETON AVE 4228 5 CALUMET AVE 4441 S MICHIGAN AVE 4428 S CALUMET AVE 4441 S MICHIGAN AVE 4525 S WABASH AVE 621 E 45TH ST 424 E 47TH ST 4108 5 CALUMET AVE 4250 S WABASH AVE 5108 S PRINCETON AVE 5310 S LA SALLE ST 424 E 46TH PL 4755 S PRINCETON AVE 5340 S LA SALLE ST 545 S PERRY AVE 5548 S PERRY AVE 5548 S PERRY AVE 5548 S LAFAYETTE AVE 5563 S LAFAYETTE AVE 5661 S LAFAYETTE AVE 5657 S | Owned by City | RM-5 RM-5 RM-5 RM-5 PD 1143 RS-3 RM-5 RM-5 RM-5 RM-5 RM-5 RM-5 RM-5 RM-5 | 3 GRAND BOULEVARD 4 GRAND BOULEVARD 5 GRAND BOULEVARD 5 GRAND BOULEVARD 6 GRAND BOULEVARD 7 GRAND BOULEVARD 7 GRAND BOULEVARD 8 FULLER PARK 8 FULLER PARK 9 FULLER PARK 9 FULLER PARK 1 FULLER PARK 1 FULLER PARK 1 WASHINGTON PARK 1 WASHINGTON PARK 1 WASHINGTON PARK 2 WASHINGTON PARK 3 WASHINGTON PARK 3 WASHINGTON PARK 4 WASHINGTON PARK 5 WASHINGTON PARK 6 WASHINGTON PARK 6 WASHINGTON PARK 7 WASHINGTON PARK 8 WASHINGTON PARK 9 WASHINGTON PARK 9 WASHINGTON PARK 1 WASHINGTON PARK 1 WASHINGTON PARK 1 WASHINGTON PARK 2 WASHINGTON PARK 3 WASHINGTON PARK 4 WASHINGTON PARK 5 WASHINGTON PARK 6 GRAND BOULEVARD 6 GRAND BOULEVARD 7 GRAND BOULEVARD 7 GRAND BOULEVARD 7 DOUGLAS | Partially Verified Unverified - Unverified - Unverified - Verified Unverified - Verified - Unverified - | 4/2/2004 |
| 20-03-316-019-0000 20-03-121-025-0000 20-03-123-010-0000 20-04-206-040-0000 20-04-226-018-0000 20-03-308-011-0000 20-03-318-009-0000 20-03-318-008-0000 20-03-422-018-0000 20-03-418-008-0000 20-03-418-008-0000 20-03-418-008-0000 20-03-418-018-0000 20-03-418-018-0000 20-03-421-016-0000 20-09-419-018-0000 20-09-419-018-0000 20-16-205-033-0000 20-16-205-033-0000 20-16-207-038-0000 20-16-207-038-0000 20-16-207-038-0000 20-16-207-038-0000 20-16-207-038-0000 20-16-207-038-0000 20-16-207-038-0000 20-16-207-038-0000 21-34-303-017-0000 20-03-407-023-0000 21-34-306-016-0000 17-34-306-016-0000 17-34-309-049-0000 20-04-403-004-0000 | 4516 S CALUMET AVE 4218 S PRAIRIE AVE 4218 S PRAIRIE AVE 3935 S DEARBORN ST 4215 S PRINCETON AVE 4228 S CALUMET AVE 4241 S MICHIGAN AVE 4525 S WABASH AVE 621 E 45TH ST 424 E 47TH ST 426 E 47TH ST 427 S PRINCETON AVE 4555 S WABASH AVE 5108 S PRINCETON AVE 5108 S PRINCETON AVE 5467 S WERNYORTH AVE 5548 S PRINCETON AVE 5547 S WERNYORTH AVE 5548 S LAFAVETTE AVE 5647 S LAFAVETTE AVE 5657 S LAFAVETTE AVE 12 E 36TH PL 431 E 44TH ST 4361 S INDIANA AVE 217 W 43RD PL | Owned by City | RM-5 RM-5 RM-5 RM-5 RM-5 RM-5 RM-5 RM-5 | 3 GRAND BOULEVARD 4 GRAND BOULEVARD 5 FULLER PARK 5 FULLER PARK 7 EVILER PARK 8 WASHINGTON PARK 9 WASHINGTON PARK 9 WASHINGTON PARK 10 WASHING | Partially Verified Unverified - Verified - Partially Verified - Verified - Verified - Unverified - | 4/2/2004 |
| 20-03-316-019-0000 20-03-121-025-0000 20-03-121-025-0000 20-04-206-040-0000 20-04-222-018-0000 20-03-308-011-0000 20-03-308-011-0000 20-03-318-009-0000 20-03-418-008-0000 20-03-418-008-0000 20-03-418-018-0000 20-09-419-018-0000 20-09-419-018-0000 20-09-419-018-0000 20-09-202-027-0000 20-16-205-033-0000 20-16-206-055-0000 20-16-207-034-0000 20-16-207-034-0000 20-16-207-034-0000 20-16-207-038-0000 20-16-207-038-0000 20-13-43-03-017-0000 20-03-440-025-0000 17-34-308-016-0000 17-34-309-049-00000 21-034-300-0400000 20-04-403-000000000000000000000000000000 | 4516 S CALUMET AVE 4218 S PRAIRIE AVE 43935 S DEARBORN ST 4215 S PRINCETON AVE 4228 S CALUMET AVE 4241 S PRINCETON AVE 4228 S CALUMET AVE 4441 S MICHIGAN AVE 4525 S WABASH AVE 621 E 45TH ST 42 E 4 ATTH ST 4108 S CALUMET AVE 4250 S WABASH AVE 5108 S PRINCETON AVE 5310 S LA SALLE ST 424 E 46TH PL 4755 S PRINCETON AVE 5548 S PERRY AVE 5548 S LAFAYETTE AVE 5548 S LAFAYETTE AVE 5647 S LAFAYETTE AVE 12 E 36TH PL 3316 S LAFAYETTE AVE 12 E 36TH PL 3615 I SINDIANA AVE 217 W 43RD PL 4738 S PRINCETON AVE | Owned by City | RM-5 RM-5 RM-5 RM-5 RM-5 RM-5 RM-5 RM-5 | 3 GRAND BOULEVARD 3 FULLER PARK 4 FULLER PARK 5 GRAND BOULEVARD 7 FULLER PARK 7 WASHINGTON PARK 8 WASHINGTON PARK 9 WASHINGTON PARK 9 WASHINGTON PARK 1 WASHINGTON PARK 1 WASHINGTON PARK 1 WASHINGTON PARK 2 WASHINGTON PARK 3 WASHINGTON PARK 3 WASHINGTON PARK 4 WASHINGTON PARK 5 WASHINGTON PARK 6 WASHINGTON PARK 7 WASHINGTON PARK 8 WASHINGTON PARK 9 WASH | Partially Verified Unverified - Verified - Verified - Unverified - | 4/2/2004 |
| 20-03-316-019-0000 20-03-121-025-0000 20-03-323-010-0000 20-04-206-040-0000 20-04-222-018-0000 20-03-308-011-0000 20-03-313-009-0000 20-03-313-009-0000 20-03-313-009-0000 20-03-418-008-0000 20-03-422-018-0000 20-03-418-018-0000 20-03-418-018-0000 20-03-419-018-0000 20-09-400-016-0000 20-09-419-018-0000 20-09-202-027-0000 20-16-206-055-0000 20-16-206-062-00000 20-16-207-034-0000 20-16-207-034-0000 20-16-207-034-0000 20-16-207-034-0000 20-13-34-30-3017-0000 20-03-407-023-0000 20-03-407-023-0000 21-33-43-03-016-00000 17-33-43-09-016-00000 17-34-309-049-0000 20-09-201-050-00000 20-09-201-050-00000 20-09-201-050-00000 20-09-201-050-00000 20-09-201-050-00000 20-09-201-050-00000 | 4516 S CALUMET AVE 4218 S PRAIRIE AVE 4218 S PRAIRIE AVE 43935 S DEARBORN ST 4215 S PRINCETON AVE 4228 S CALUMET AVE 4241 S MICHIGAN AVE 4228 S CALUMET AVE 4441 S MICHIGAN AVE 4251 S WABASH AVE 621 E 45TH ST 424 E 47TH ST 420 S WABASH AVE 5108 S PRINCETON AVE 5310 S LA SALLE ST 424 E 46TH PL 4755 S PRINCETON AVE 5548 S PERRY AVE 5548 S PERRY AVE 5548 S LAFAYETTE AVE 5548 S LAFAYETTE AVE 5631 S LAFAYETTE AVE 12 E 36TH PL 431 E 44TH ST 4322 S VERNON AVE 17 E 36TH PL 4738 S PRINCETON AVE 4738 S PRINCETON AVE 4738 S PRINCETON AVE | Owned by City | RM-5 RM-5 RM-5 RM-5 RM-5 PD 1143 RS-3 RM-5 RM-5 RM-5 RM-5 RM-5 RT-4 RT-4 RT-4 RT-4 RT-4 RT-5 RM-5 RM-5 RM-5 RM-5 RM-5 RM-5 RM-5 RM | 3 GRAND BOULEVARD 4 GRAND BOULEVARD 5 GRAND BOULEVARD 5 GRAND BOULEVARD 6 GRAND BOULEVARD 7 FULLER PARK 7 FULLER PARK 8 FULLER PARK 9 FULLER PARK 9 FULLER PARK 9 WASHINGTON PARK 9 WASHINGTON PARK 9 WASHINGTON PARK 10 WASHINGTON PARK 10 WASHINGTON PARK 10 WASHINGTON PARK 11 WASHINGTON PARK 12 WASHINGTON PARK 13 WASHINGTON PARK 14 WASHINGTON PARK 15 WASHINGTON PARK 16 WASHINGTON PARK 17 WASHINGTON PARK 18 WASHINGTON PARK 18 WASHINGTON PARK 19 WASHINGTON PARK 20 WASHINGTON PARK 3 WASHINGTON PARK 3 WASHINGTON PARK 4 WASHINGTON PARK 5 WASHINGTON PARK 5 WASHINGTON PARK 6 WASHINGTON PARK 7 WASHINGTON PARK 7 WASHINGTON PARK 7 WASHINGTON PARK 7 WASHINGTON PARK 8 WASHINGTON PARK 9 WASHINGTON PARK | Partially Verified Unverified - Verified - Verified - Unverified - | 4/2/2004 |
| 20-03-316-019-0000 20-03-121-025-0000 20-03-123-010-0000 20-04-206-040-0000 20-04-226-018-0000 20-03-122-036-0000 20-03-308-011-0000 20-03-318-009-0000 20-03-418-008-0000 20-03-416-013-0000 20-03-116-013-0000 20-03-116-013-0000 20-03-116-013-0000 20-03-121-016-0000 20-03-202-0000 20-03-202-0000 20-16-205-033-0000 20-16-205-033-0000 20-16-207-038-0000 20-16-207-038-0000 20-16-207-038-0000 20-16-207-038-0000 20-16-207-038-0000 21-34-303-017-0000 20-03-407-023-0000 21-34-303-017-0000 20-03-407-023-0000 20-03-407-023-0000 20-03-407-023-0000 20-03-407-023-0000 20-03-407-023-0000 20-03-407-023-0000 20-03-407-023-0000 20-03-407-023-0000 20-03-407-023-0000 20-03-407-023-0000 20-03-407-023-0000 20-03-407-023-0000 20-03-407-023-0000 20-03-407-023-0000 20-03-407-023-0000 20-03-407-023-0000 20-03-407-03-0000 20-03-407-03-0000 | 4516 S CALUMET AVE 4218 S PRAIRIE AVE 4218 S PRAIRIE AVE 4393 S DEARBORN ST 4215 S PRINCETON AVE 4228 S CALUMET AVE 4241 S MICHIGAN AVE 44525 S WABASH AVE 621 E 45TH ST 424 E 47TH ST 426 E 47TH ST 427 S PRINCETON AVE 4250 S WABASH AVE 5108 S PRINCETON AVE 5108 S PRINCETON AVE 5108 S PRINCETON AVE 5467 S WENTWORTH AVE 5548 S PERRY AVE 5548 S LAFAYETTE AVE 5647 S LAFAYETTE AVE 5647 S WENTWORTH AVE 5648 S LAFAYETTE AVE 5647 S LAFAYETTE AVE 5646 S LAFAYETTE AVE 5647 S LAFAYETTE AVE 5637 S LAFAYETTE AVE 5647 S LAFAYETTE AVE 5648 S LAFAYETTE AVE 5649 S LAFAYETTE AVE 5641 S LAFAYETTE AVE 5637 S LAFAYETTE AVE 12 E 36TH PL 431 E 44TH ST 431 E 44TH ST 432 S VERNON AVE 17 E 36TH PL 4738 S PRINCETON AVE 4738 S PRINCETON AVE 4957 S PRAIRIE AVE | Owned by City | RM-5 RM-5 RM-5 RM-5 RM-5 RM-5 RM-5 RM-5 | 3 GRAND BOULEVARD 3 FULLER PARK 4 FULLER PARK 5 FULLER PARK 5 WASHINGTON PARK 5 WASHINGTON PARK 6 WASHINGTON PARK 7 WASHINGTON PARK 8 WASHINGTON PARK 9 WASHINGTON PARK 9 WASHINGTON PARK 10 WASHINGTON PARK 11 WASHINGTON PARK 11 WASHINGTON PARK 12 WASHINGTON PARK 13 WASHINGTON PARK 14 WASHINGTON PARK 15 WASHINGTON PARK 15 WASHINGTON PARK 16 WASHINGTON PARK 17 WASHINGTON PARK 18 WASHINGTON PARK | Partially Verified Unverified - Verified - Verified - Verified - Verified - Verified - Unverified - | 4/2/2004 |
| 20-03-316-019-0000 20-03-121-025-0000 20-03-121-025-0000 20-04-206-040-0000 20-04-222-018-0000 20-03-122-036-0000 20-03-308-011-0000 20-03-313-009-0000 20-03-318-008-0000 20-03-418-008-0000 20-03-418-008-0000 20-09-400-016-0000 20-09-409-016-0000 20-09-419-018-0000 20-09-419-018-0000 20-09-202-027-0000 20-16-204-029-0000 20-16-206-035-0000 20-16-206-035-0000 20-16-207-034-0000 20-16-207-034-0000 20-16-207-034-0000 20-16-207-034-0000 20-13-34-309-049-0000 21-34-30-017-0000 20-03-407-025-0000 21-34-309-049-0000 20-03-407-025-0000 21-34-309-049-0000 20-03-0000 20-01-016-016-0000 21-31-35-0000 20-01-016-016-0000 20-01-016-016-0000 20-01-016-016-0000 20-01-016-016-0000 20-01-016-016-0000 20-01-015-00000 20-01-015-00000 20-01-015-00000 20-01-015-00000 20-01-015-00000 20-01-015-00000 20-01-015-00000 20-01-015-00000 | 4516 S CALUMET AVE 4218 5 PRAIRIE AVE 4643 S CALUMET AVE 3935 S DEARBORN ST 4215 5 PRINCETON AVE 4228 S CALUMET AVE 4241 S MCHIGAN AVE 4421 S MCHIGAN AVE 4525 S WABASH AVE 621 E 45TH ST 42 E 4 ATTH ST 4108 S CALUMET AVE 5108 S PRINCETON AVE 5310 S LA SALLE ST 424 E 46TH PL 4755 S PRINCETON AVE 5548 S PERRY AVE 5548 S LAFAYETTE AVE 5548 S LAFAYETTE AVE 5547 S LAFAYETTE AVE 5647 S PRAIRIE AVE 5162 S CALUMET AVE 5162 S CALUMET AVE 5162 S CALUMET AVE | Owned by City | RM-5 RM-5 RM-5 RM-5 RM-5 RM-5 RM-5 RM-5 | 3 GRAND BOULEVARD 4 GRAND BOULEVARD 5 GRAND BOULEVARD 5 GRAND BOULEVARD 6 GRAND BOULEVARD 7 GRAND GRAN | Partially Verified Unverified - Unverified - Unverified - Verified Unverified - Verified Verified - Unverified - | 4/2/2004 |
| 20-03-316-019-0000 20-03-121-025-0000 20-03-123-010-0000 20-04-226-040-0000 20-04-226-040-0000 20-03-122-036-0000 20-03-308-011-0000 20-03-318-009-0000 20-03-418-038-0000 20-03-418-038-0000 20-03-418-038-0000 20-03-118-034-0000 20-03-118-034-0000 20-03-118-034-0000 20-03-118-034-0000 20-03-121-016-0000 20-03-121-016-0000 20-03-03-03-03-03-03-03-03-03-03-03-03-03 | 4516 S CALUMET AVE 4218 S PRAIRIE AVE 4218 S PRAIRIE AVE 43935 S DEARBORN ST 4215 S PRINCETON AVE 4228 S CALUMET AVE 4241 S MICHIGAN AVE 4228 S CALUMET AVE 4441 S MICHIGAN AVE 4251 S WABASH AVE 621 E 45TH ST 424 E 47TH ST 420 S WABASH AVE 5108 S PRINCETON AVE 5310 S LA SALLE ST 424 E 46TH PL 4755 S PRINCETON AVE 5340 S PRINCETON AVE 5548 S PERRY AVE 5548 S LAFAYETTE AVE 5545 S LAFAYETTE AVE 5631 S LAFAYETTE AVE 5632 S LAFAYETTE AVE 5631 S LAFAYETTE AVE 5632 S LAFAYETTE AVE 5635 S LAFAYETTE AVE 5631 S LAFAYETTE AVE 5632 S CALUMET AVE 5163 S CALUMET AVE 5145 S PRINCETON AVE | Owned by City | RM-5 RM-5 RM-5 RM-5 RM-5 RM-5 RM-5 RM-5 | 3 GRAND BOULEVARD 4 GRAND BOULEVARD 5 GRAND BOULEVARD 5 GRAND BOULEVARD 6 GRAND BOULEVARD 7 SPULER PARK 7 SPULER PARK 8 ENGLEWOOD 7 WASHINGTON PARK 8 WASHINGTON PARK 9 WASHINGTON PARK 10 WASHINGTON PARK 11 WASHINGTON PARK 11 WASHINGTON PARK 12 WASHINGTON PARK 13 WASHINGTON PARK 14 WASHINGTON PARK 15 WASHINGTON PARK 16 WASHINGTON PARK 17 WASHINGTON PARK 18 WASHINGTON PARK 18 WASHINGTON PARK 28 WASHINGTON PARK 39 WASHINGTON PARK 40 WASHINGTON PARK 40 WASHINGTON PARK 40 WASHINGTON PARK 41 WASHINGTON PARK 42 WASHINGTON PARK 43 WASHINGTON PARK 44 WASHINGTON PARK 45 WASHINGTON PARK 46 WASHINGTON PARK 47 WASHINGTON PARK 47 WASHINGTON PARK 48 WASHINGTON | Partially Verified Unverified - Verified - Verified - Unverified - | 4/2/2004 |
| 20-03-316-019-0000 20-03-121-025-0000 20-03-123-010-0000 20-04-206-040-0000 20-04-226-018-0000 20-03-122-036-0000 20-03-308-011-0000 20-03-318-009-0000 20-03-318-009-0000 20-03-418-008-0000 20-03-418-008-0000 20-03-416-013-0000 20-03-416-013-0000 20-03-419-016-0000 20-03-421-016-0000 20-03-421-016-0000 20-03-421-016-0000 20-16-205-033-0000 20-16-205-033-0000 20-16-207-038-0000 20-16-207-038-0000 20-16-207-038-0000 20-16-207-038-0000 20-16-207-038-0000 20-16-207-038-0000 20-16-207-038-0000 20-16-207-038-0000 20-16-207-038-0000 20-13-43-036-016-0000 17-34-309-049-0000 20-03-400-025-0000 20-03-400-025-0000 20-10-116-016-0000 20-10-116-016-0000 20-10-116-016-0000 20-09-410-025-0000 20-09-410-025-0000 20-09-416-003-0000 | 4516 S CALUMET AVE 4218 S PRAIRIE AVE 4218 S PRAIRIE AVE 4393 S DEARBORN ST 4215 S PRINCETON AVE 4228 S CALUMET AVE 4228 S CALUMET AVE 4441 S MICHIGAN AVE 4525 S WABASH AVE 621 E 45TH ST 424 E 47TH ST 4108 S CALUMET AVE 4250 S WABASH AVE 5108 S PRINCETON AVE 5310 S LA SALLE ST 424 E 46TH PL 4755 S PRINCETON AVE 5547 S WENTWORTH AVE 5548 S PERRY AVE 5548 S LAFAVETTE AVE 5647 S LAFAVETTE AVE 5648 S LAFAVETTE AVE 5649 S LAFAVETTE AVE 5649 S LAFAVETTE AVE 5647 S LAFAVETTE AVE 5657 S LAFAVETTE AVE 5658 S LAFAVETTE AVE 5659 S LAFAVETTE AVE 5165 S CALUMET AVE 5145 S PRINCETON AVE 5369 S SHIFLOS AVE | Owned by City | RM-5 RM-5 RM-5 RM-5 RM-5 RM-5 RM-5 RM-5 | 3 GRAND BOULEVARD 3 FULLER PARK 4 FULLER PARK 5 ENGLEWOOD 5 WASHINGTON PARK 5 WASHINGTON PARK 5 WASHINGTON PARK 6 WASHINGTON PARK 7 WASHINGTON PARK 8 WASHINGTON PARK 9 WASHINGTON PARK 9 WASHINGTON PARK 10 WASHINGTON PARK 11 WASHINGTON PARK 11 WASHINGTON PARK 12 WASHINGTON PARK 13 GRAND BOULEVARD 13 GRAND BOULEVARD 14 GRAND BOULEVARD 15 GRAND BOULEVARD 16 GRAND BOULEVARD 17 WASHINGTON PARK 17 WASHINGTON PARK 18 FULLER PARK | Partially Verified Unverified - Verified - Verified - Verified - Verified - Verified - Unverified - | 4/2/2004 |
| 20-03-316-019-0000 20-03-121-025-0000 20-03-121-025-0000 20-04-226-040-0000 20-04-226-018-0000 20-03-122-036-0000 20-03-308-011-0000 20-03-313-009-0000 20-03-418-008-0000 20-03-418-008-0000 20-03-418-008-0000 20-03-416-013-0000 20-09-410-016-0000 20-09-419-018-0000 20-09-419-018-0000 20-16-204-029-0000 20-16-206-055-0000 20-16-206-055-0000 20-16-207-034-0000 20-16-207-034-0000 20-16-207-034-0000 20-16-207-034-0000 20-13-34-309-049-0000 20-03-407-023-0000 20-03-407-023-0000 20-03-407-023-0000 20-03-407-023-0000 20-03-407-023-0000 20-03-407-023-0000 20-03-407-023-0000 20-03-407-023-0000 20-03-407-023-0000 20-03-407-023-0000 20-03-407-023-0000 20-03-407-023-0000 20-03-407-023-0000 20-03-407-023-0000 20-03-407-023-0000 20-03-407-023-0000 20-03-407-035-035-0000 20-03-416-003-0000 20-03-416-003-0000 20-03-416-003-0000 20-03-416-003-0000 20-03-416-003-0000 | 4516 S CALUMET AVE 4218 5 PRAIRIE AVE 4643 S CALUMET AVE 3935 S DEARBORN ST 4215 5 PRINCETON AVE 4228 S CALUMET AVE 4241 S MCHIGAN AVE 4421 S MCHIGAN AVE 4525 S WABASH AVE 621 E 45TH ST 42 E 47TH ST 4108 S CALUMET AVE 4250 S WABASH AVE 5108 S PRINCETON AVE 5310 S LA SALLE ST 424 E 46TH PL 4755 S PRINCETON AVE 5545 S PRINCETON AVE 5548 S PERRY AVE 5548 S LAFAYETTE AVE 5546 S LAFAYETTE AVE 5647 S PRAIRIE AVE 5162 S CALUMET AVE 5162 S CALUMET AVE 5163 S PRINCETON AVE 5370 S S PRINCETON AVE | Owned by City | RM-5 RM-5 RM-5 RM-5 RM-5 PD 1143 RS-3 RM-5 RM-5 RT-4 RT-4 B3-3 RM-5 RM-5 RM-5 RM-5 RM-5 RM-5 RM-5 RM-5 | 3 GRAND BOULEVARD 4 GRAND BOULEVARD 5 GRAND BOULEVARD 5 GRAND BOULEVARD 6 GRAND BOULEVARD 7 GRAND BOULEVARD 7 GRAND BOULEVARD 7 GRAND BOULEVARD 7 FULLER PARK 8 FULLER PARK 9 WASHINGTON PARK 9 WASHINGTON PARK 10 FULLER PARK | Partially Verified Unverified - | 4/2/2004 |
| 20-03-316-019-0000 20-03-121-025-0000 20-03-123-010-0000 20-04-206-040-0000 20-04-226-018-0000 20-03-122-036-0000 20-03-308-011-0000 20-03-318-009-0000 20-03-418-038-0000 20-03-418-038-0000 20-03-418-038-0000 20-03-118-034-0000 20-03-118-034-0000 20-03-118-034-0000 20-03-118-034-0000 20-03-121-016-0000 20-03-202-027-0000 20-16-205-033-0000 20-16-205-033-0000 20-16-207-038-0000 20-16-207-038-0000 20-16-207-038-0000 20-16-207-038-0000 20-13-34-303-017-0000 20-03-407-023-0000 21-34-303-017-0000 20-03-407-023-0000 20-03-407-023-0000 20-03-407-035-0000 20-03-407-035-0000 20-03-407-035-0000 20-03-407-035-0000 20-03-407-035-0000 20-03-407-035-0000 20-03-407-035-0000 20-03-407-035-0000 20-03-407-035-0000 20-03-407-035-0000 20-03-407-030-0000 20-03-416-003-0000 20-03-110-035-0000 20-03-110-035-0000 | 4516 S CALUMET AVE 4218 S PRAIRIE AVE 4218 S PRAIRIE AVE 4043 S CALUMET AVE 3935 S DEARBORN ST 4215 S PRINCETON AVE 4228 S CALUMET AVE 4441 S MICHIGAN AVE 4521 S WABASH AVE 621 E 45TH ST 424 E 47TH ST 420 S CALUMET AVE 450 S WABASH AVE 5108 S PRINCETON AVE 5310 S LA SALLE ST 424 E 46TH PL 4755 S PRINCETON AVE 5340 S PRINCETON AVE 5547 S WENTWORTH AVE 5548 S PERRY AVE 5548 S LAFAYETTE AVE 5641 S LAFAYETTE AVE 5631 S LAFAYETTE AVE 5631 S LAFAYETTE AVE 5631 S LAFAYETTE AVE 5631 S LAFAYETTE AVE 5632 S LAFAYETTE AVE 5635 S LAFAYETTE AVE 5647 S LAFAYETTE AVE 5647 S LAFAYETTE AVE 5648 S JAFAYETTE AVE 5649 S JAFAYETTE AVE 5649 S JAFAYETTE AVE 5641 S LAFAYETTE AVE 5645 S LAFAYETTE AVE 5645 S LAFAYETTE AVE 5645 S LAFAYETTE AVE 5647 S LAFAYETTE AVE 5648 S JAFAYETTE AVE 5648 S JAFAYETTE AVE 5649 S JAFAYETTE AVE 5649 S JAFAYETTE AVE 5641 S INDIANA AVE 217 W 43RD PL 4738 S PRINCETON AVE 4350 S SPRINCETON AVE 5309 S SHINCETON AVE 5309 S SHINCIANO AVE | Owned by City | RM-5 RM-5 RM-5 RM-5 RM-5 RM-5 RM-5 RM-5 | 3 GRAND BOULEVARD 3 FULLER PARK 4 FULLER PARK 5 FULLER PARK 5 WASHINGTON PARK 6 WASHINGTON PARK 7 WASHINGTON PARK 8 WASHINGTON PARK 9 WASHINGTON PARK 9 WASHINGTON PARK 10 WASHINGTON PARK 10 WASHINGTON PARK 10 WASHINGTON PARK 11 WASHINGTON PARK 12 WASHINGTON PARK 13 WASHINGTON PARK 14 WASHINGTON PARK 15 GRAND BOULEVARD 16 GRAND BOULEVARD 17 GRAND BOULEVARD 18 GRAND BOULE | Partially Verified Unverified - Verified - Verified - Unverified - | 4/2/2004 |
| 20-03-316-019-0000 20-03-121-025-0000 20-03-123-010-0000 20-04-206-040-0000 20-04-206-040-0000 20-03-308-011-0000 20-03-318-009-0000 20-03-318-008-0000 20-03-418-008-0000 20-03-418-008-0000 20-03-418-008-0000 20-03-419-018-0000 20-03-419-018-0000 20-03-419-018-0000 20-03-421-016-0000 20-09-419-018-0000 20-16-205-033-0000 20-16-205-033-0000 20-16-207-038-0000 20-16-207-038-0000 20-16-207-038-0000 20-16-207-038-0000 20-16-207-038-0000 20-16-207-038-0000 20-16-207-038-0000 20-16-207-038-0000 20-16-207-038-0000 20-16-207-038-0000 20-10-307-0000 20-03-400-025-0000 17-34-309-049-0000 20-09-402-009-0000 20-10-116-016-0000 20-09-410-025-0000 20-09-410-025-0000 20-09-410-003-0000 20-09-416-003-0000 20-10-310-031-0000 20-10-310-031-00000 20-10-310-030-00000 20-10-311-020-00000 | 4516 S CALUMET AVE 4218 S PRAIRIE AVE 4218 S PRAIRIE AVE 4393 S DEARBORN ST 4215 S PRINCETON AVE 4228 S CALUMET AVE 4241 S MICHIGAN AVE 4421 S MICHIGAN AVE 4525 S WABASH AVE 621 E 45TH ST 424 E 47TH ST 4108 S CALUMET AVE 4250 S WABASH AVE 5108 S PRINCETON AVE 5108 S PRINCETON AVE 5108 S PRINCETON AVE 5528 S PRINCETON AVE 5547 S WENTWORTH AVE 5548 S PERRY AVE 5548 S LAFAVETTE AVE 5647 S WENTWORTH AVE 5548 S LAFAVETTE AVE 5647 S LAFAVETTE AVE 5148 S PRINCETON AVE 4728 S PRINCETON AVE 4728 S PRINCETON AVE 5145 S PRINCETON AVE 5145 S PRINCETON AVE 5350 S S SHIELDS AVE 5308 S SINELDS AVE 5308 S INDIANA AVE 5316 S PRAIRIE AVE | Owned by City | RM-5 RM-5 RM-5 RM-5 RM-5 RM-5 RM-5 RM-5 | 3 GRAND BOULEVARD 3 FULLER PARK 4 FULLER PARK 5 ENGLEWOOD 5 WASHINGTON PARK 5 WASHINGTON PARK 6 WASHINGTON PARK 7 WASHINGTON PARK 8 WASHINGTON PARK 9 WASHINGTON PARK 9 WASHINGTON PARK 10 WASHINGTON PARK 11 WASHINGTON PARK 11 WASHINGTON PARK 12 WASHINGTON PARK 13 FULLER PARK 14 FULLER PARK 15 FULLER PARK 15 FULLER PARK 16 FULLER PARK 17 FULLER PARK 17 FULLER PARK 18 WASHINGTON PARK 28 WASHINGTON PARK 38 WASHINGTON PARK 39 WASHINGTON PARK 30 WASHINGTON PARK | Partially Verified Unverified - Verified - Verified - Verified - Unverified - | 4/2/2004 |
| 20-03-316-019-0000 20-03-121-025-0000 20-03-121-025-0000 20-04-206-040-0000 20-04-222-018-0000 20-03-308-011-0000 20-03-313-009-0000 20-03-318-008-0000 20-03-318-008-0000 20-03-418-008-0000 20-03-418-008-0000 20-03-418-018-0000 20-09-419-018-0000 20-09-419-018-0000 20-09-419-018-0000 20-09-202-027-0000 20-16-204-029-0000 20-16-206-055-0000 20-16-207-034-0000 20-16-207-034-0000 20-16-207-034-0000 20-16-207-034-0000 20-16-207-038-0000 20-16-207-038-0000 20-16-207-038-0000 20-16-207-038-0000 20-16-207-038-0000 20-16-207-038-0000 20-16-207-038-0000 20-16-207-038-0000 20-16-207-038-0000 20-16-207-038-0000 20-16-207-038-0000 20-16-207-038-0000 20-16-207-038-0000 20-16-207-038-0000 20-16-207-038-0000 20-16-207-038-0000 20-03-407-023-0000 20-03-407-023-0000 20-03-407-023-0000 20-03-407-023-0000 20-03-410-025-0000 20-03-416-003-0000 20-03-416-003-0000 20-10-310-031-0000 20-10-310-031-0000 20-10-311-020-0000 | 4516 S CALUMET AVE 4218 5 PRAIRIE AVE 4431 S CALUMET AVE 3935 S DEARBORN ST 4215 5 PRINCETON AVE 4228 S CALUMET AVE 4241 S MICHIGAN AVE 4421 S MICHIGAN AVE 44525 S WABASH AVE 621 E 45TH ST 424 E 47TH ST 4108 S CALUMET AVE 4250 S WABASH AVE 5108 S PRINCETON AVE 5310 S LA SALLE ST 424 E 46TH PL 4755 S PRINCETON AVE 5547 S WENTWORTH AVE 5548 S PERRY AVE 5548 S LAFAYETTE AVE 5546 S LAFAYETTE AVE 5647 S LAFAYETTE AVE 518 S LAFAYETTE AVE 518 S LAFAYETTE AVE 518 S AFRINCETON AVE 4957 S PRAIRIE AVE 5162 S CALUMET AVE 5163 S PRINCETON AVE 5309 S S HINLEDS AVE 5309 S S HINLEDS AVE 5308 S INDIANA AVE 5414 S INDIANA AVE 5414 S INDIANA AVE | Owned by City | RM-5 RM-5 RM-5 RM-5 RM-5 PD 1143 RS-3 RM-5 RM-5 RM-5 RM-5 RM-5 RM-5 RM-5 RM-5 | 3 GRAND BOULEVARD 4 GRAND BOULEVARD 5 FULLER PARK 5 FULLER PARK 6 FULLER PARK 7 WASHINGTON PARK 7 WASHINGTON PARK 8 WASHINGTON PARK 9 WASHINGTON PARK 9 WASHINGTON PARK 10 WASHINGTON PARK 11 WASHINGTON PARK 12 WASHINGTON PARK 13 WASHINGTON PARK 14 WASHINGTON PARK 15 WASHINGTON PARK 16 WASHINGTON PARK 17 WASHINGTON PARK 18 FULLER PARK 18 WASHINGTON PARK | Partially Verified Unverified - Verified - Verified - Unverified - Unv | 4/2/2004 |
| 20-03-316-019-0000 20-03-121-025-0000 20-03-123-010-0000 20-04-206-040-0000 20-04-226-018-0000 20-03-122-036-0000 20-03-308-011-0000 20-03-318-009-0000 20-03-418-008-0000 20-03-418-008-0000 20-03-418-038-0000 20-03-118-034-0000 20-03-118-034-0000 20-03-118-034-0000 20-03-118-034-0000 20-03-12-018-0000 20-03-12-018-0000 20-03-421-016-0000 20-03-421-016-0000 20-16-205-033-0000 20-16-205-033-0000 20-16-205-033-0000 20-16-207-038-0000 20-16-207-038-0000 20-16-207-038-0000 20-16-207-038-0000 20-13-34-303-017-0000 20-03-407-023-0000 20-03-407-039-0000 20-03-400-050-0000 20-03-400-050-0000 20-03-03-05-0000 20-03-03-05-0000 20-03-03-05-0000 20-03-0000 20-03-00000 20-03-00000 20-03-00000 20-03-10-050-0000 20-03-10-050-0000 20-03-11-00000 20-03-11-00000 20-10-11-000000 20-10-11-000000 20-10-11-0000000 20-10-11-00000000 20-10-11-0000000000 | 4516 S CALUMET AVE 4218 S PRAIRIE AVE 4218 S PRAIRIE AVE 4393 S DEARBORN ST 4215 S PRINCETON AVE 4228 S CALUMET AVE 4441 S MICHIGAN AVE 4521 S WABASH AVE 621 E 45TH ST 424 E 47TH ST 420 S CALUMET AVE 4250 S WABASH AVE 5108 S PRINCETON AVE 5310 S LA SALLE ST 424 E 46TH PL 4755 S PRINCETON AVE 5547 S WENTWORTH AVE 5548 S PERRY AVE 5548 S LAFAYETTE AVE 5641 S LAFAYETTE AVE 5651 S LAFAYETTE AVE 5651 S LAFAYETTE AVE 5651 S LAFAYETTE AVE 5651 S LAFAYETTE AVE 5652 S LAFAYETTE AVE 5653 S S SHELDS AVE 5165 S PRAIRIE AVE 5165 S PRAIRIE AVE 5308 S INDIANA AVE 5308 S INDIANA AVE 5316 S PRAIRIE AVE 5306 S PRAIRIE AVE | Owned by City | RM-5 RM-5 RM-5 RM-5 RM-5 RM-5 RM-5 RM-5 | 3 GRAND BOULEVARD 3 FULLER PARK 4 FULLER PARK 5 FULLER PARK 6 WASHINGTON PARK 7 WASHINGTON PARK 7 WASHINGTON PARK 8 WASHINGTON PARK 9 WASHINGTON PARK 9 WASHINGTON PARK 10 WASHINGTON PARK 10 WASHINGTON PARK 11 WASHINGTON PARK 12 WASHINGTON PARK 13 WASHINGTON PARK 14 WASHINGTON PARK 15 WASHINGTON PARK 16 GRAND BOULEVARD 17 GRAND BOULEVARD 18 GRAND BOULE | Partially Verified Unverified - Verified - Verified - Verified - Unverified - Unver | 4/2/2004 |
| 20-03-316-019-0000 20-03-121-025-0000 20-03-121-025-0000 20-04-206-040-0000 20-04-206-040-0000 20-03-308-011-0000 20-03-318-009-0000 20-03-318-008-0000 20-03-318-008-0000 20-03-418-008-0000 20-03-418-008-0000 20-03-416-013-0000 20-03-419-018-03000 20-03-419-018-03000 20-03-419-018-03000 20-03-421-016-0000 20-09-202-027-0000 20-16-205-033-0000 20-16-205-033-0000 20-16-207-038-0000 20-16-207-038-0000 20-16-207-038-0000 20-16-207-038-0000 20-16-207-038-0000 20-16-207-038-0000 20-16-207-038-0000 20-16-207-038-0000 20-10-310-035-035-0000 20-09-402-009-0000 20-10-310-031-0000 20-09-410-025-0000 20-09-410-025-0000 20-10-310-031-0000 20-10-310-031-0000 20-10-310-031-0000 20-10-311-020-0000 20-10-111-007-0000 20-10-111-007-0000 20-09-111-007-0000 20-09-111-1007-00000 20-09-111-1007-00000 20-09-111-1007-00000 20-10-111-007-00000 | 4516 S CALUMET AVE 4218 S PRAIRIE AVE 4218 S PRAIRIE AVE 4393 S DEARBORN ST 4215 S PRINCETON AVE 4228 S CALUMET AVE 4241 S MICHIGAN AVE 4241 S MICHIGAN AVE 4525 S WABASH AVE 621 E 45TH ST 424 E 47TH ST 4108 S CALUMET AVE 4250 S WABASH AVE 5108 S PRINCETON AVE 5108 S PRINCETON AVE 5108 S PRINCETON AVE 5528 S PRINCETON AVE 5528 S PRINCETON AVE 5528 S LAFAVETTE AVE 5547 S WENTWORTH AVE 5548 S LAFAVETTE AVE 5647 S WENTWORTH AVE 5548 S LAFAVETTE AVE 5647 S LAFAVETTE AVE 5148 S PRINCETON AVE 472 S GATH PL 4738 S PRINCETON AVE 4757 S PRAIRIE AVE 5145 S PRINCETON AVE 5145 S PRINCETON AVE 5257 S PRINCETON AVE 5308 S SHIELDS AVE 5308 S SHIELDS AVE 5316 S PRAIRIE AVE | Owned by City | RM-5 RM-5 RM-5 RM-5 RM-5 RM-5 RM-5 RM-5 | 3 GRAND BOULEVARD 3 FULLER PARK 4 FULLER PARK 5 ENGLEWOOD 5 WASHINGTON PARK 5 WASHINGTON PARK 6 WASHINGTON PARK 7 WASHINGTON PARK 8 WASHINGTON PARK 9 WASHINGTON PARK 9 WASHINGTON PARK 10 WASHINGTON PARK 11 WASHINGTON PARK 11 WASHINGTON PARK 12 WASHINGTON PARK 13 FULLER PARK 14 FULLER PARK 15 FULLER PARK 15 FULLER PARK 16 FULLER PARK 17 FULLER PARK 17 FULLER PARK 18 WASHINGTON PARK 18 WASHINGTON PARK 19 WASHINGTON PARK 19 FULLER PARK 19 FULLER PARK 10 WASHINGTON | Partially Verified Unverified - Verified - Verified - Verified - Unverified - Unver | 4/2/2004 |
| 20-03-316-019-0000 20-03-121-025-0000 20-03-121-025-0000 20-04-206-040-0000 20-04-222-018-0000 20-03-308-011-0000 20-03-313-009-0000 20-03-313-009-0000 20-03-318-038-0000 20-03-418-008-0000 20-03-418-008-0000 20-03-418-008-0000 20-09-419-018-0000 20-09-419-018-0000 20-09-419-018-0000 20-09-202-027-0000 20-16-204-029-0000 20-16-204-029-0000 20-16-206-055-0000 20-16-207-034-0000 20-16-207-034-0000 20-16-207-034-0000 20-16-207-038-0000 20-16-207-038-0000 20-16-207-038-0000 20-16-207-038-0000 20-16-207-038-0000 20-16-207-038-0000 20-16-207-038-0000 20-16-207-038-0000 20-16-207-038-0000 20-16-207-038-0000 20-16-207-038-0000 20-16-207-038-0000 20-16-207-038-0000 20-16-207-038-0000 20-16-207-038-0000 20-16-207-038-0000 20-03-407-023-0000 20-03-407-023-0000 20-03-407-023-0000 20-03-407-023-0000 20-03-410-025-0000 20-09-416-003-0000 20-09-416-003-0000 20-10-310-031-0000 20-10-311-020-0000 20-10-111-020-0000 20-09-416-049-0000 | 4516 S CALUMET AVE 4218 5 PRAIRIE AVE 4633 S CALUMET AVE 3935 S DEARBORN ST 4215 5 PRINCETON AVE 4228 S CALUMET AVE 4241 S MCHIGAN AVE 4421 S MCHIGAN AVE 44525 S WABASH AVE 621 E 45TH ST 42 E 4 ATTH ST 4108 S CALUMET AVE 5108 5 PRINCETON AVE 5310 S LA SALLE ST 424 E 46TH PL 4755 5 PRINCETON AVE 5310 S LA SALLE ST 424 E 46TH PL 4755 5 PRINCETON AVE 5548 5 PRRY AVE 5548 S LAFAYETTE AVE 5548 S LAFAYETTE AVE 5546 S LAFAYETTE AVE 5647 S LAFAYETTE AVE 162 S LAFAYETTE AVE 163 S LAFAYETTE AVE 163 S LAFAYETTE AVE 164 S LAFAYETTE AVE 165 S S LAFAYETTE AVE 165 S S LAFAYETTE AVE 162 S CALUMET AVE 173 S PRAIRIE AVE 161 S PRINCETON AVE 4957 S PRAIRIE AVE 5145 S PRINCETON AVE 5309 S S HINLOS AVE 5309 S S HINLOS AVE 5309 S S HINLOS AVE 5316 S PRAIRIE AVE 5316 S PRAIRIE AVE 5316 S PRAIRIE AVE 5316 S PRAIRIE AVE | Owned by City | RM-5 RM-5 RM-5 RM-5 RM-5 PD 1143 RS-3 RM-5 RM-5 RM-5 RM-5 RM-5 RM-5 RM-5 RM-5 | 3 GRAND BOULEVARD 4 GRAND BOULEVARD 5 FULLER PARK 5 FULLER PARK 6 FULLER PARK 7 WASHINGTON PARK 7 WASHINGTON PARK 8 WASHINGTON PARK 9 WASHINGTON PARK 9 WASHINGTON PARK 10 WASHINGTON PARK 11 WASHINGTON PARK 12 WASHINGTON PARK 13 WASHINGTON PARK 14 WASHINGTON PARK 15 WASHINGTON PARK 16 WASHINGTON PARK 17 WASHINGTON PARK 18 WASHINGTON PARK 18 FULLER PARK 18 FULLER PARK 18 FULLER PARK 18 FULLER PARK 18 WASHINGTON PARK 18 WASHINGT | Partially Verified Unverified - Verified - Unverified - U | 4/2/2004 |
| 20-03-316-019-0000 20-03-121-025-0000 20-03-123-010-0000 20-04-206-040-0000 20-04-226-018-0000 20-03-122-036-0000 20-03-308-011-0000 20-03-318-009-0000 20-03-418-008-0000 20-03-418-008-0000 20-03-418-038-0000 20-03-118-034-0000 20-03-118-034-0000 20-03-118-034-0000 20-03-118-034-0000 20-03-421-016-0000 20-09-419-018-0000 20-16-205-033-0000 20-16-205-033-0000 20-16-207-038-0000 20-16-207-038-0000 20-16-207-038-0000 20-16-207-038-0000 20-16-207-038-0000 20-16-207-038-0000 20-16-207-038-0000 20-13-34-303-017-0000 20-03-407-023-0000 21-34-306-016-0000 21-34-306-016-0000 20-03-407-039-0000 20-03-407-039-0000 20-03-407-039-0000 20-03-10-10-10-10-10-10-0000 20-03-10-10-10-10-10-0000 20-03-11-0050-0000 20-03-11-0050-0000 20-03-11-0050-0000 20-10-311-020-0000 20-10-311-020-0000 20-10-111-007-0000 20-09-211-007-0000 20-09-211-007-0000 20-09-211-007-0000 20-09-211-007-0000 | 4516 S CALUMET AVE 4218 S PRAIRIE AVE 4218 S PRAIRIE AVE 4393 S DEARBORN ST 4215 S PRINCETON AVE 4228 S CALUMET AVE 4441 S MICHIGAN AVE 4525 S WABASH AVE 621 E 45TH ST 424 E 47TH ST 420 S CALUMET AVE 4250 S WABASH AVE 5108 S PRINCETON AVE 5310 S LA SALLE ST 424 E 46TH PL 4755 S PRINCETON AVE 5547 S WENTWORTH AVE 5548 S PERRY AVE 5548 S LAFAYETTE AVE 5641 S LAFAYETTE AVE 5642 S LAFAYETTE AVE 5645 S LAFAYETTE AVE 5651 S LAFAYETTE AVE 5652 S LAFAYETTE AVE 5653 S LAFAYETTE AVE 5653 S LAFAYETTE AVE 5654 S LAFAYETTE AVE 5654 S LAFAYETTE AVE 5655 S LAFAYETTE AVE 5655 S LAFAYETTE AVE 5655 S LAFAYETTE AVE 5651 S LORINGEN AVE 217 W 43RD PL 4738 S PRINCETON AVE 4955 S PRAIRIE AVE 5162 S CALUMET AVE 5308 S INDIANA AVE 5316 S PRAIRIE AVE 5308 S INDIANA AVE 5316 S PRAIRIE AVE 5306 S PRAIRIE AVE 5306 S PRAIRIE AVE 5316 S PRAIRIE AVE | Owned by City | RM-5 RM-5 RM-5 RM-5 RM-5 RM-5 RM-5 RM-5 | 3 GRAND BOULEVARD 3 FULLER PARK 4 FULLER PARK 5 FULLER PARK 6 WASHINGTON PARK 7 WASHINGTON PARK 7 WASHINGTON PARK 8 WASHINGTON PARK 9 WASHINGTON PARK 9 WASHINGTON PARK 10 WASHINGTON PARK 11 WASHINGTON PARK 12 WASHINGTON PARK 13 WASHINGTON PARK 14 WASHINGTON PARK 15 WASHINGTON PARK 16 GRAND BOULEVARD 17 GRAND BOULEVARD 18 GRAND BOULEVARD 18 GRAND BOULEVARD 19 ULLER PARK 18 FULLER PARK 18 FULLER PARK 18 FULLER PARK 18 FULLER PARK 18 WASHINGTON PARK 18 WASHINGTON PARK 18 GRAND BOULEVARD 18 FULLER PARK 18 FULLER PARK 18 GRAND BOULEVARD 18 GR | Partially Verified Unverified - Verified - Verified - Unverified - Unv | 4/2/2004 |
| 20-03-316-019-0000 20-03-121-025-0000 20-03-123-010-0000 20-04-206-040-0000 20-04-206-040-0000 20-03-308-011-0000 20-03-318-009-0000 20-03-318-008-0000 20-03-318-008-0000 20-03-418-008-0000 20-03-418-008-0000 20-03-416-013-0000 20-03-419-018-0000 20-03-419-018-0000 20-03-421-016-0000 20-09-202-027-0000 20-16-205-033-0000 20-16-205-033-0000 20-16-206-035-0000 20-16-207-038-0000 20-16-207-038-0000 20-16-207-038-0000 20-16-207-038-0000 20-16-207-038-0000 20-16-207-038-0000 20-16-207-038-0000 20-16-207-038-0000 20-16-207-038-0000 20-16-207-038-0000 20-16-207-038-0000 20-03-400-025-0000 17-34-309-049-0000 20-03-400-025-0000 20-03-400-025-0000 20-03-400-025-0000 20-03-400-010-030-0000 20-10-116-016-0000 20-10-310-030-0000 20-10-310-030-0000 20-10-311-020-0000 20-10-111-007-0000 20-09-416-003-0000 20-09-416-003-0000 20-09-416-003-0000 20-09-418-009-0000 20-09-418-009-0000 20-09-418-009-0000 20-09-418-009-0000 20-09-418-009-0000 20-09-418-009-0000 20-09-418-009-0000 20-09-418-009-0000 20-09-418-009-0000 20-09-418-009-0000 20-09-418-009-0000 20-09-418-009-0000 20-09-418-009-0000 | 4516 S CALUMET AVE 4218 S PRAIRIE AVE 4218 S PRAIRIE AVE 4393 S DEARBORN ST 4215 S PRINCETON AVE 4228 S CALUMET AVE 4241 S MICHIGAN AVE 4228 S CALUMET AVE 4441 S MICHIGAN AVE 4525 S WABASH AVE 621 E 45TH ST 424 E 47TH ST 4108 S CALUMET AVE 4250 S WABASH AVE 5108 S PRINCETON AVE 5310 S LA SALLE ST 424 E 45TH PL 4755 S PRINCETON AVE 5310 S LA SALLE ST 424 E 45TH PL 4755 S PRINCETON AVE 5547 S WENTWORTH AVE 5548 S PERRY AVE 5548 S LAFAVETTE AVE 5647 S WENTWORTH AVE 5548 S LAFAVETTE AVE 5647 S LAFAVETTE AVE 5647 S LAFAVETTE AVE 5647 S LAFAVETTE AVE 5647 S LAFAVETTE AVE 12 E 36TH PL 431 E 44TH ST 4312 S VERNON AVE 17 E 36TH PL 4361 S INDIANA AVE 17 W 438D PL 4738 S PRINCETON AVE 4957 S PRAIRIE AVE 5145 S PRINCETON AVE 5145 S PRINCETON AVE 5145 S PRINCETON AVE 5308 S SHIELDS AVE 5308 S INDIANA AVE 5414 S INDIANA AVE 5414 S INDIANA AVE 5414 S INDIANA AVE 5414 S INDIANA AVE 5348 S PRAIRIE AVE 4906 S MICHIGAN AVE 5348 S PRAIRIE AVE | Owned by City | RM-5 RM-5 RM-5 RM-5 RM-5 RM-5 RM-5 RM-5 | 3 GRAND BOULEVARD 3 FULLER PARK 4 FULLER PARK 5 ENGLEWOOD 5 WASHINGTON PARK 5 WASHINGTON PARK 6 WASHINGTON PARK 7 WASHINGTON PARK 8 WASHINGTON PARK 9 WASHINGTON PARK 9 WASHINGTON PARK 10 FULLER PARK 10 FULLER PARK 10 FULLER PARK 10 FULLER PARK 10 WASHINGTON PARK 11 WASHINGTON PARK 12 WASHINGTON PARK 13 FULLER PARK 14 FULLER PARK 15 FULLER PARK 15 FULLER PARK 16 FULLER PARK 17 FULLER PARK 17 FULLER PARK 18 | Partially Verified Unverified - Verified - Verified - Verified - Unverified - Unver | 4/2/2004 |
| 20-03-316-019-0000 20-03-121-025-0000 20-03-123-010-0000 20-04-226-040-0000 20-04-226-040-0000 20-03-308-011-0000 20-03-308-011-0000 20-03-318-009-0000 20-03-418-008-0000 20-03-418-008-0000 20-03-418-03-0000 20-03-118-034-0000 20-03-118-034-0000 20-03-118-034-0000 20-03-121-018-0000 20-03-121-018-0000 20-03-202-027-0000 20-16-205-033-0000 20-16-205-033-0000 20-16-207-038-0000 20-16-207-038-0000 20-16-207-038-0000 20-16-207-038-0000 20-16-207-038-0000 20-16-207-038-0000 20-16-207-038-0000 20-16-207-038-0000 20-16-207-038-0000 20-16-207-038-0000 20-16-207-038-0000 20-16-207-038-0000 20-16-207-038-0000 20-16-207-038-0000 20-16-207-038-0000 20-16-207-038-0000 20-03-407-023-0000 20-03-407-023-0000 20-03-407-038-0000 20-03-407-038-0000 20-03-407-038-0000 20-03-407-038-0000 20-03-407-038-0000 20-03-407-038-0000 20-03-407-038-0000 20-03-407-038-0000 20-03-407-038-0000 20-03-407-038-0000 20-03-407-038-0000 20-03-408-038-0000 20-03-408-038-0000 20-03-408-038-0000 20-03-410-038-0000 20-03-410-038-0000 20-03-416-039-0000 20-03-416-049-0000 20-03-218-007-0000 20-03-116-049-0000 20-03-116-049-0000 20-03-116-049-0000 20-03-116-049-0000 20-03-116-049-0000 20-03-116-049-0000 20-03-116-049-0000 20-03-116-049-0000 20-03-116-049-0000 20-03-116-049-0000 20-03-116-049-0000 20-03-116-049-0000 20-03-116-049-0000 20-03-116-049-0000 20-03-116-049-0000 20-03-116-049-0000 20-03-116-049-0000 20-03-116-049-0000 20-03-116-049-0000 20-03-116-049-0000 20-03-116-049-0000 20-03-116-049-0000 20-03-116-049-0000 20-03-116-049-0000 20-03-116-049-0000 20-03-116-049-0000 20-03-116-049-0000 20-03-116-049-0000 20-03-116-049-0000 20-03-116-049-0000 20-03-116-049-0000 20-03-116-049-0000 20-03-116-049-0000 20-03-116-049-0000 20-03-116-049-0000 20-03-116-049-0000 20-03-116-049-0000 20-03-116-049-0000 20-03-116-049-0000 20-03-116-049-0000 20-03-116-049-0000 20-03-116-049-0000 20-03-116-049-0000 20-03-116-049-0000 20-03-116-049-0000 20-03-116-049-0000 20-03-116-049-0000 20-03-116-049-0000 20-03-116-049-0000 20-03-116-049-0000 | 4516 S CALUMET AVE 4218 S PRAIRIE AVE 4218 S PRAIRIE AVE 4393 S DEARBORN ST 4215 S PRINCETON AVE 4228 S CALUMET AVE 4241 S MICHIGAN AVE 4228 S CALUMET AVE 4441 S MICHIGAN AVE 4228 S CALUMET AVE 4441 S MICHIGAN AVE 4251 S WABASH AVE 621 E 45TH ST 424 E 47TH ST 420 S WABASH AVE 5108 S PRINCETON AVE 5310 S LA SALLE ST 424 E 46TH PL 4755 S PRINCETON AVE 5547 S WENTWORTH AVE 5548 S PERRY AVE 5548 S PERRY AVE 5548 S LAFAYETTE AVE 5548 S LAFAYETTE AVE 5631 S LAFAYETTE AVE 5631 S LAFAYETTE AVE 5631 S LAFAYETTE AVE 5657 S LAFAYETTE AVE 5657 S LAFAYETTE AVE 5631 S LAFAYETTE AVE 5632 S LAFAYETTE AVE 5631 S LAFAYETTE AVE 5631 S LAFAYETTE AVE 5632 S LAFAYETTE AVE 5635 S LAFAYETTE AVE 5635 S LAFAYETTE AVE 5637 S LAFAYETTE AVE 5638 S LAFAYETTE AVE 5162 S CALUMET AVE 5173 S PRINCETON AVE 5173 S PRINCETON AVE 5309 S SHIELDS AVE 5308 S INDIANA AVE 5414 S INDIANA AVE 5414 S INDIANA AVE 5414 S INDIANA AVE 5415 S PRAIRIE AVE 5406 S MICHIGAN AVE 5415 S PRAIRIE AVE 5403 S PRINCETON AVE 5415 S PRAIRIE AVE 5416 S PRAIRIE AVE 5416 S PRAIRIE AVE 5416 S PRAIRIE AVE 5417 S SHIELDS AVE 5418 S PRINCETON AVE | Owned by City Ow | RM-5 RM-5 RM-5 RM-5 RM-5 RM-5 PD 1143 RS-3 RM-5 RM-5 RM-5 RM-5 RM-5 RM-5 RM-5 RM-5 | 3 GRAND BOULEVARD 4 GRAND BOULEVARD 5 GRAND BOULEVARD 5 FULLER PARK 5 FULLER PARK 6 ENGLEWOOD 7 WASHINGTON PARK 7 WASHINGTON PARK 7 WASHINGTON PARK 8 WASHINGTON PARK 9 WASHINGTON PARK 9 WASHINGTON PARK 10 WASHINGTON PARK 11 WASHINGTON PARK 12 WASHINGTON PARK 13 FULLER PARK 14 FULLER PARK 15 FULLER PARK 15 FULLER PARK 16 WASHINGTON PARK 17 WASHINGTON PARK 18 WASHINGTON PARK 18 WASHINGTON PARK 19 WASHINGTON PARK 19 WASHINGTON PARK 20 WASHINGTON PARK 3 WASHINGTON PARK 3 WASHINGTON PARK 4 GRAND BOULEVARD 5 FULLER PARK 5 FULLER PARK 6 GRAND BOULEVARD 7 FULLER PARK | Partially Verified Unverified - | 4/2/2004 |
| 20-03-316-019-0000 20-03-121-025-0000 20-03-121-025-0000 20-04-206-040-0000 20-04-226-018-0000 20-03-122-036-0000 20-03-308-011-0000 20-03-318-009-0000 20-03-318-008-0000 20-03-422-018-0000 20-03-422-018-0000 20-03-118-038-0000 20-03-118-038-0000 20-03-118-038-0000 20-03-12-018-0000 20-03-12-018-0000 20-03-202-027-0000 20-16-205-033-0000 20-16-205-033-0000 20-16-205-033-0000 20-16-207-038-0000 20-16-207-038-0000 20-16-207-038-0000 20-16-207-038-0000 20-13-34-303-017-0000 20-03-407-023-0000 21-33-306-016-0000 21-33-306-016-0000 20-03-401-016-0000 20-03-401-016-0000 20-03-401-016-00000 20-03-401-016-00000 20-03-401-016-00000 20-03-401-016-00000 20-03-401-016-00000 20-03-401-016-00000 20-03-401-016-00000 20-03-401-016-00000 20-03-401-010-010-010-010-010-010-010-010-010 | 4516 S CALUMET AVE 4218 S PRAIRIE AVE 4218 S PRAIRIE AVE 4393 S DEARBORN ST 4215 S PRINCETON AVE 4228 S CALUMET AVE 4441 S MICHIGAN AVE 4525 S WABASH AVE 621 E 45TH ST 424 E 47TH ST 426 E 47TH ST 427 E 47TH ST 428 S CALUMET AVE 4550 S WABASH AVE 5108 S PRINCETON AVE 5108 S PRINCETON AVE 5108 S PRINCETON AVE 557 S LAFAVETTE AVE 558 S LAFAVETTE AVE 5613 S LAFAVETTE AVE 5631 S LAFAVETTE AVE 5632 S LAFAVETTE AVE 5632 S LAFAVETTE AVE 5635 S LAFAVETTE AVE 5631 S LAFAVETTE AVE 5632 S LAFAVETTE AVE 5635 S LAFAVETTE AVE 5631 S LAFAVETTE AVE 5632 S CALUMET AVE 5162 S CALUMET AVE 5163 S PRAIRIE AVE 5309 S SHIELDS AVE 5308 S HICLIGAN AVE 5316 S PRAIRIE AVE 4906 S MICHIGAN AVE 5334 S PRINCETON AVE 5333 S PRINCETON AVE 5333 S PRINCETON AVE 5333 S PRAIRIE AVE | Owned by City | RM-5 RM-5 RM-5 RM-5 RM-5 RM-5 RM-5 RM-5 | 3 GRAND BOULEVARD 3 FULLER PARK 4 FULLER PARK 5 FULLER PARK 6 WASHINGTON PARK 7 WASHINGTON PARK 8 WASHINGTON PARK 9 WASHINGTON PARK 9 WASHINGTON PARK 10 WASHINGTON PARK 10 WASHINGTON PARK 10 WASHINGTON PARK 10 WASHINGTON PARK 11 WASHINGTON PARK 12 WASHINGTON PARK 13 WASHINGTON PARK 14 WASHINGTON PARK 15 WASHINGTON PARK 16 GRAND BOULEVARD 17 GRAND BOULEVARD 18 GRAND BOULEVARD 19 WASHINGTON PARK 18 FULLER PARK 18 FULLER PARK 18 FULLER PARK 18 FULLER PARK 19 FULLER PARK 19 FULLER PARK 20 WASHINGTON PARK 3 WASHINGTON PARK 3 WASHINGTON PARK 3 WASHINGTON PARK 4 WASHINGTON PARK 5 FULLER PARK 5 FULLER PARK 6 GRAND BOULEVARD 7 GRAND BOULEVARD | Partially Verified Unverified - Partially Verified - Verified - Verified - Unverified - Unverifi | 4/2/2004 |
| 20-03-316-019-0000 20-03-121-025-0000 20-03-121-025-0000 20-04-206-040-0000 20-04-226-018-0000 20-03-308-011-0000 20-03-318-009-0000 20-03-318-008-0000 20-03-318-008-0000 20-03-418-008-0000 20-03-418-008-0000 20-03-416-013-0000 20-09-419-018-0000 20-09-419-018-0000 20-09-419-018-0000 20-09-202-027-0000 20-16-204-029-0000 20-16-206-055-0000 20-16-206-055-0000 20-16-207-042-0000 20-16-207-042-0000 20-16-207-042-0000 17-34-303-017-0000 20-03-4007-023-0000 17-34-309-049-0000 17-34-309-049-0000 20-10-116-016-0000 20-10-105-050000 20-10-116-016-0000 20-10-116-016-0000 20-10-116-016-0000 20-10-116-016-0000 20-10-116-016-0000 20-10-116-016-0000 20-10-116-016-0000 20-10-116-016-0000 20-10-116-016-0000 20-10-116-016-0000 20-10-116-016-0000 20-10-116-016-0000 20-10-111-007-0000 20-10-110-007-00000 20-10-111-007-00000 20-10-111-007-00000 20-09-211-009-00000 20-09-211-009-00000 20-09-211-009-00000 20-09-211-009-00000 20-09-211-009-00000 20-09-211-009-00000 20-09-211-009-00000 20-09-211-009-00000 20-09-211-009-00000 20-09-211-000000000000000000000000000000 | 4516 S CALUMET AVE 4218 S PRAIRIE AVE 4218 S PRAIRIE AVE 4393 S DEARBORN ST 4215 S PRINCETON AVE 4228 S CALUMET AVE 4241 S MICHIGAN AVE 4228 S CALUMET AVE 4441 S MICHIGAN AVE 4525 S WABASH AVE 621 E 45TH ST 424 E 47TH ST 4108 S CALUMET AVE 4250 S WABASH AVE 5108 S PRINCETON AVE 5310 S LA SALLE ST 424 E 45TH PL 4755 S PRINCETON AVE 5310 S LA SALLE ST 424 E 45TH PL 4755 S PRINCETON AVE 5547 S WENTWORTH AVE 5548 S PERRY AVE 5548 S LAFAVETTE AVE 5647 S WENTWORTH AVE 5548 S LAFAVETTE AVE 5667 S LAFAVETTE AVE 5667 S LAFAVETTE AVE 5675 S LAFAVETTE AVE 1657 S LAFAVETTE AVE 12 E 36TH PL 431 E 44TH ST 431 E 44TH ST 432 S VERNON AVE 17 E 36TH PL 4361 S INDIANA AVE 17 W 43RD PL 4738 S PRINCETON AVE 4957 S PRAIRIE AVE 5309 S SHIELDS AVE 5308 S INDIANA AVE 5145 S PRINCETON AVE 5316 S PRAIRIE AVE 4906 S MICHIGAN AVE 5315 S PRAIRIE AVE 4906 S MICHIGAN AVE 5334 S PRINCETON AVE 5335 S PRAIRIE AVE 5336 S PRAIRIE AVE 5336 S PRAIRIE AVE 5337 S PRAIRIE AVE | Owned by City | RM-5 RM-5 RM-5 RM-5 RM-5 RM-5 RM-5 RM-5 | 3 GRAND BOULEVARD 4 GRAND BOULEVARD 5 FULLER PARK 5 FULLER PARK 6 FOR STAND FOR | Partially Verified Unverified - | 4/2/2004 |
| 20-03-316-019-0000 20-03-121-025-0000 20-03-123-010-0000 20-04-226-040-0000 20-04-226-018-0000 20-03-308-011-0000 20-03-308-011-0000 20-03-318-009-0000 20-03-418-008-0000 20-03-418-008-0000 20-03-418-03-0000 20-03-118-034-0000 20-03-118-034-0000 20-03-118-034-0000 20-03-120-0000 20-03-120-0000 20-03-120-0000 20-03-120-0000 20-03-120-0000 20-03-120-0000 20-03-120-0000 20-03-120-0000 20-03-120-0000 20-03-120-0000 20-03-120-0000 20-03-120-0000 20-03-120-0000 20-03-120-0000 20-03-120-0000 20-03-120-0000 20-03-120-0000 20-03-120-0000 20-03-120-0000 20-03-120-0000 20-03-120-0000 20-03-120-0000 20-03-120-0000 20-03-120-0000 20-03-120-0000 20-03-120-0000 20-03-120-0000 20-03-120-0000 20-03-120-0000 20-03-120-0000 20-03-120-0000 20-03-120-00000 20-03-120-00000 20-03-120-00000 20-03-120-00000 20-03-120-00000 20-03-120-00000 20-03-120-00000 20-03-120-00000 20-03-120-00000 20-03-120-00000 20-03-120-12-00000 20-10-310-00000 20-10-310-00000 20-10-310-00000 20-10-310-00000 20-10-310-00000 20-10-310-00000 20-10-310-00000 20-10-310-00000 20-10-310-00000 20-10-310-00000 20-10-310-00000 20-10-310-00000 20-10-310-00000 20-10-310-00000 20-10-310-00000 20-10-310-00000 20-10-310-00000 20-10-310-00000 20-10-310-00000 20-10-310-00000 20-10-310-00000 20-10-310-00000 20-10-310-00000 20-10-310-00000 20-10-310-00000 20-10-310-00000 20-10-310-00000 20-10-310-00000 20-10-310-00000 20-10-310-000000 20-10-310-00000000 20-10-310-000000000000000000000000000000 | 4516 S CALUMET AVE 4218 S PRAIRIE AVE 4218 S PRAIRIE AVE 4393 S DEARBORN ST 4215 S PRINCETON AVE 4228 S CALUMET AVE 4241 S MICHIGAN AVE 4228 S CALUMET AVE 4441 S MICHIGAN AVE 4525 S WABASH AVE 621 E 45TH ST 424 E 47TH ST 426 E 47TH ST 427 S WABASH AVE 5108 S PRINCETON AVE 5310 S LA SALLE ST 424 E 46TH PL 4755 S PRINCETON AVE 5547 S WENTWORTH AVE 5548 S PERRY AVE 5547 S WATTE AVE 5547 S LAFAYETTE AVE 5647 S LAFAYETTE AVE 5647 S LAFAYETTE AVE 5651 S LAFAYETTE AVE 5651 S LAFAYETTE AVE 5647 S LAFAYETTE AVE 5648 S LAFAYETTE AVE 5649 S LAFAYETTE AVE 5649 S LAFAYETTE AVE 5649 S LAFAYETTE AVE 5647 S LAFAYETTE AVE 5648 S LAFAYETTE AVE 5649 S LAFAYETTE AVE 5649 S PRAINE AVE 5162 S CALUMET AVE 5145 S PRAINE AVE 5345 S PRINCETON AVE 5353 S PRAINE AVE 5345 S PRAINE AVE 5360 S WABASH AVE 5346 S WABASH AVE 5346 S WABASH AVE 5346 S WABASH AVE 5341 S WABASH AVE | Owned by City Ow | RM-5 RM-5 RM-5 RM-5 RM-5 RM-5 RM-5 RM-5 | 3 GRAND BOULEVARD 4 GRAND BOULEVARD 5 GRAND BOULEVARD 5 FULLER PARK 5 FULLER PARK 6 ENGLEWOOD 7 WASHINGTON PARK 7 WASHINGTON PARK 7 WASHINGTON PARK 8 WASHINGTON PARK 9 WASHINGTON PARK 9 WASHINGTON PARK 10 WASHINGTON PARK 11 WASHINGTON PARK 12 WASHINGTON PARK 13 FULLER PARK 14 FULLER PARK 15 FULLER PARK 15 FULLER PARK 16 FULLER PARK 17 FULLER PARK 17 FULLER PARK 18 GRAND BOULEVARD 18 FULLER PARK 19 FULLER PARK 20 FULLER PARK 31 WASHINGTON PARK 32 WASHINGTON PARK 33 WASHINGTON PARK 34 WASHINGTON PARK 35 WASHINGTON PARK 36 WASHINGTON PARK 37 WASHINGTON PARK 38 WASHINGTON PARK 39 WASHINGTON PARK 39 WASHINGTON PARK 30 W | Partially Verified Unverified - Verified - Verified - Verified - Unverified - Unver | 4/2/2004 |
| 20-03-316-019-0000 20-03-121-025-0000 20-03-121-025-0000 20-04-206-040-0000 20-04-206-040-0000 20-03-22-018-0000 20-03-308-011-0000 20-03-318-009-0000 20-03-318-009-0000 20-03-416-013-0000 20-03-116-013-0000 20-03-116-013-0000 20-03-116-013-0000 20-03-12-018-0000 20-03-22-018-0000 20-03-22-018-0000 20-03-22-0000 20-16-205-033-0000 20-16-205-033-0000 20-16-207-038-0000 20-16-207-038-0000 20-16-207-038-0000 20-16-207-038-0000 20-16-207-038-0000 20-16-207-038-0000 20-16-207-038-0000 20-16-207-038-0000 20-16-207-038-0000 20-16-207-038-0000 20-16-207-038-0000 20-16-207-038-0000 20-16-207-038-0000 20-16-207-038-0000 20-16-207-038-0000 20-16-207-038-0000 20-16-207-038-0000 20-03-400-025-0000 20-03-400-025-0000 20-03-400-050-0000 20-10-310-0310-0000 20-10-310-0310-0000 20-10-311-020-0000 20-10-311-020-0000 20-10-311-020-0000 20-10-311-020-0000 20-10-311-012-00000 20-10-312-012-0000 20-10-312-012-0000 20-10-310-031-00000 20-10-311-031-00000 20-10-311-031-00000 20-10-311-031-00000 20-10-311-031-00000 20-10-311-031-00000 20-10-311-031-00000 20-10-310-031-00000 20-10-310-031-00000 20-10-310-031-00000 20-10-310-031-00000 20-10-310-031-00000 20-10-310-0310-00000 20-10-310-0310-00000 20-10-310-0310-00000 20-10-310-0310-00000 20-10-310-0310-00000 20-10-310-0310-00000 20-10-310-0310-00000 20-10-310-0310-00000 20-10-310-0310-00000 20-10-310-0310-00000 20-10-310-0310-00000 20-10-310-0310-00000 20-10-310-0310-00000 20-10-310-0310-00000 20-10-310-0310-00000 20-10-310-0310-00000 20-10-310-0310-00000 20-10-310-0310-00000 20-10-310-0310-00000 20-10-310-0310-00000 20-10-310-0310-00000 20-10-310-0310-00000 20-10-310-0310-00000 20-10-310-0310-00000 20-10-310-0310-00000 20-10-310-0310-00000 20-10-310-0310-00000 20-10-310-0310-00000 20-10-310-0310-00000 20-10-310-0310-0000000000000000000000000 | 4516 S CALUMET AVE 4218 S PRAIRIE AVE 4218 S PRAIRIE AVE 4393 S DEARBORN ST 4215 S PRINCETON AVE 4228 S CALUMET AVE 4441 S MICHIGAN AVE 4441 S MICHIGAN AVE 4525 S WABASH AVE 621 E 45TH ST 424 E 47TH ST 426 E 47TH ST 427 E 47TH ST 428 S CALUMET AVE 428 S CALUMET AVE 428 S S WABASH AVE 5108 S PRINCETON AVE 5310 S LA SALLE ST 424 E 46TH PL 4755 S PRINCETON AVE 5547 S WENTWORTH AVE 5548 S PERRY AVE 5548 S LAFAYETTE AVE 5647 S WENTWORTH AVE 5548 S LAFAYETTE AVE 5647 S LAFAYETTE AVE 5647 S LAFAYETTE AVE 5631 S LAFAYETTE AVE 5631 S LAFAYETTE AVE 5647 S LAFAYETTE AVE 5631 S LAFAYETTE AVE 5647 S LAFAYETTE AVE 5647 S LAFAYETTE AVE 5648 S LAFAYETTE AVE 5647 S LAFAYETTE AVE 5647 S LAFAYETTE AVE 5648 S LAFAYETTE AVE 5647 S LAFAYETTE AVE 5657 S LAFAYETTE AVE 5658 S LAFAYETTE AVE 5659 S LAFAYETTE AVE 5162 S CALUMET AVE 5108 S PRINCETON AVE 5308 S INDIANA AVE 5316 S PRAIRIE AVE 5316 S PRAIRIE AVE 5334 S PRINCETON AVE 5335 S PRINCETON AVE 5335 S PRINCETON AVE 5336 S PRAIRIE AVE 5337 S PRAIRIE AVE 5338 S PRINCETON AVE 5338 S PRINCETON AVE 5337 S PRAIRIE AVE 5360 S WABASH AVE 5316 S WABASH AVE | Owned by City Ow | RM-5 RM-5 RM-5 RM-5 RM-5 RM-5 RM-5 RM-5 | 3 GRAND BOULEVARD 3 FULLER PARK 3 FULLER PARK 3 FULLER PARK 3 WASHINGTON PARK 4 WASHINGTON PARK 5 WASHINGTON PARK 5 WASHINGTON PARK 6 GRAND BOULEVARD 7 GRAND BOULEVARD 8 GRAND BOULEVARD 9 GRAND BOULEVARD 9 GRAND BOULEVARD 1 GRAND BOULEVARD 1 GRAND BOULEVARD 1 GRAND BOULEVARD 2 GRAND BOULEVARD 3 WASHINGTON PARK 4 FULLER PARK 5 FULLER PARK 5 FULLER PARK 6 GRAND BOULEVARD 7 GRAND BOULEVARD 7 GRAND BOULEVARD 8 GRAND BOULEVARD 9 GRAND BOULEVARD 9 GRAND BOULEVARD 1 GRAND BOULEVARD 2 GRAND BOULEVARD 3 FULLER PARK 3 GRAND BOULEVARD 4 GRAND BOULEVARD 5 FULLER PARK 6 GRAND BOULEVARD 7 GRAND BOULEVARD 8 GRAND BOULEVARD 9 GRAND | Partially Verified Unverified - Verified - Verified - Verified - Verified - Unverified - Unverif | 4/2/2004 |
| 20-03-316-019-0000 20-03-121-025-0000 20-03-121-025-0000 20-04-206-040-0000 20-04-222-018-0000 20-03-212-036-0000 20-03-308-011-0000 20-03-318-008-0000 20-03-318-008-0000 20-03-418-008-0000 20-03-418-008-0000 20-03-416-013-0000 20-09-419-018-0000 20-09-419-018-0000 20-09-419-018-0000 20-16-206-035-0000 20-16-206-035-0000 20-16-207-038-0000 20-16-207-038-0000 20-16-207-038-0000 20-16-207-038-0000 20-16-207-038-0000 20-16-207-038-0000 20-16-207-038-0000 20-16-207-038-0000 20-16-207-038-0000 20-16-207-038-0000 20-16-207-038-0000 20-16-207-038-0000 20-16-207-038-0000 20-16-207-038-0000 20-16-207-038-0000 20-16-207-038-0000 20-16-207-038-0000 20-16-207-038-0000 20-16-207-038-0000 20-03-400-035-0000 20-03-400-035-0000 20-09-410-035-0000 20-09-410-035-0000 20-09-416-038-0000 20-09-416-038-0000 20-10-310-031-0000 20-09-211-007-0000 20-09-211-007-0000 20-09-211-007-0000 20-09-211-007-0000 20-09-211-007-0000 20-09-211-00000 20-09-211-00000 20-09-211-000000 20-10-310-031-0000 20-10-310-031-0000 20-10-310-031-0000 20-10-310-031-0000 20-10-310-031-0000 20-10-310-031-0000 20-10-310-031-0000 20-10-310-031-0000 20-10-310-031-0000 20-10-310-031-0000 20-10-310-031-0000 20-10-310-031-0000 20-10-310-031-0000 20-10-310-031-0000 20-10-310-031-0000 20-10-310-031-0000 20-10-310-031-0000 | 4516 S CALUMET AVE 4218 S PRAIRIE AVE 4218 S PRAIRIE AVE 43935 S DEARBORN ST 4215 S PRINCETON AVE 4228 S CALUMET AVE 4241 S MICHIGAN AVE 4228 S CALUMET AVE 4441 S MICHIGAN AVE 4525 S WABASH AVE 621 E 45TH ST 424 E 47TH ST 4108 S CALUMET AVE 4250 S WABASH AVE 5108 S PRINCETON AVE 5108 S PRINCETON AVE 5310 S LA SALLE ST 424 E 45TH PL 4755 S PRINCETON AVE 5545 S PRINCETON AVE 5547 S WENTWORTH AVE 5548 S PERRY AVE 5548 S LAFAYETTE AVE 5546 S LAFAYETTE AVE 5647 S LAFAYETTE AVE 5648 S LAFAYETTE AVE 5647 S LAFAYETTE AVE 5648 S LAFAYETTE AVE 5649 S LAFAYETTE AVE 5649 S LAFAYETTE AVE 5641 S LAFAYETTE AVE 5657 S LAFAYETTE AVE 5647 S LAFAYETTE AVE 5658 S LAFAYETTE AVE 5658 S LAFAYETTE AVE 5659 S LAFAYETTE AVE 5659 S PRINCETON AVE 5162 S CALUMET AVE 5163 S S PRAIRIE AVE 5163 S ALLUMET AVE 5343 S PRAIRIE AVE 5043 S PRINCETON AVE 5343 S PRAIRIE AVE 5043 S PRAIRIE AVE 5045 S WABASH AVE 5341 S WABASH AVE 5342 S INDIANA AVE 5160 S WABASH AVE 5160 S MABASH AVE 5160 S MABASH AVE 5160 S MICHIGAN AVE 5161 S INDIANA AVE | Owned by City Ow | RM-5 RM-5 RM-5 RM-5 RM-5 PD 1143 RS-3 RM-5 RM-5 RM-5 RM-5 RM-5 RM-5 RM-5 RM-5 | 3 GRAND BOULEVARD 4 GRAND BOULEVARD 5 GRAND BOULEVARD 5 FULLER PARK 5 FULLER PARK 6 WASHINGTON PARK 7 WASHINGTON PARK 8 WASHINGTON PARK 9 WASHINGTON PARK 9 WASHINGTON PARK 10 WASHINGTON PARK 11 WASHINGTON PARK 12 WASHINGTON PARK 13 FULLER PARK 14 FULLER PARK 15 FULLER PARK 15 FULLER PARK 16 FULLER PARK 17 FULLER PARK 18 WASHINGTON PARK 19 WASHINGTON PARK 20 WASHINGTON PARK 21 WASHINGTON PARK 22 WASHINGTON PARK 23 WASHINGTON PARK 24 WASHINGTON PARK 25 WASHINGTON PARK 26 WASHINGTON PARK 27 WASHINGTON PARK 28 WASHINGTON PARK 28 WASHINGTON PARK 28 WASHINGTON PARK 29 WASHINGTON PARK 20 WASHINGTON PARK 20 WASHINGTON PARK 20 WASHINGTON PARK 21 WASHINGTON PARK 22 WASHINGTON PARK 23 WASHINGTON PARK 24 WASHINGTON PARK 25 WASHINGTON PARK 26 WASHINGTON PARK 27 WASHINGTON PARK 28 WASHINGTON PARK 28 WASHINGTON PARK 29 WASHINGTON PARK 29 WASHINGTON PARK 20 WASHINGTON PARK 20 WASHINGTON PARK 20 WASHINGTON PARK 20 WASHINGTON PARK 21 WASHINGTON P | Partially Verified Unverified - | 4/2/2004 |
| 20-03-316-019-0000 20-03-121-025-0000 20-03-121-025-0000 20-04-206-040-0000 20-04-206-040-0000 20-03-22-018-0000 20-03-308-011-0000 20-03-318-009-0000 20-03-318-009-0000 20-03-416-013-0000 20-03-116-013-0000 20-03-116-013-0000 20-03-116-013-0000 20-03-12-018-0000 20-03-22-018-0000 20-03-22-018-0000 20-03-22-0000 20-16-205-033-0000 20-16-205-033-0000 20-16-207-038-0000 20-16-207-038-0000 20-16-207-038-0000 20-16-207-038-0000 20-16-207-038-0000 20-16-207-038-0000 20-16-207-038-0000 20-16-207-038-0000 20-16-207-038-0000 20-16-207-038-0000 20-16-207-038-0000 20-16-207-038-0000 20-16-207-038-0000 20-16-207-038-0000 20-16-207-038-0000 20-16-207-038-0000 20-16-207-038-0000 20-03-400-025-0000 20-03-400-025-0000 20-03-400-050-0000 20-10-310-0310-0000 20-10-310-0310-0000 20-10-311-020-0000 20-10-311-020-0000 20-10-311-020-0000 20-10-311-020-0000 20-10-311-012-00000 20-10-312-012-0000 20-10-312-012-0000 20-10-310-031-00000 20-10-311-031-00000 20-10-311-031-00000 20-10-311-031-00000 20-10-311-031-00000 20-10-311-031-00000 20-10-311-031-00000 20-10-310-031-00000 20-10-310-031-00000 20-10-310-031-00000 20-10-310-031-00000 20-10-310-031-00000 20-10-310-0310-00000 20-10-310-0310-00000 20-10-310-0310-00000 20-10-310-0310-00000 20-10-310-0310-00000 20-10-310-0310-00000 20-10-310-0310-00000 20-10-310-0310-00000 20-10-310-0310-00000 20-10-310-0310-00000 20-10-310-0310-00000 20-10-310-0310-00000 20-10-310-0310-00000 20-10-310-0310-00000 20-10-310-0310-00000 20-10-310-0310-00000 20-10-310-0310-00000 20-10-310-0310-00000 20-10-310-0310-00000 20-10-310-0310-00000 20-10-310-0310-00000 20-10-310-0310-00000 20-10-310-0310-00000 20-10-310-0310-00000 20-10-310-0310-00000 20-10-310-0310-00000 20-10-310-0310-00000 20-10-310-0310-00000 20-10-310-0310-00000 20-10-310-0310-0000000000000000000000000 | 4516 S CALUMET AVE 4218 S PRAIRIE AVE 4218 S PRAIRIE AVE 4393 S DEARBORN ST 4215 S PRINCETON AVE 4228 S CALUMET AVE 4441 S MICHIGAN AVE 4441 S MICHIGAN AVE 4525 S WABASH AVE 621 E 45TH ST 424 E 47TH ST 426 E 47TH ST 427 E 47TH ST 428 S CALUMET AVE 428 S CALUMET AVE 428 S S WABASH AVE 5108 S PRINCETON AVE 5310 S LA SALLE ST 424 E 46TH PL 4755 S PRINCETON AVE 5547 S WENTWORTH AVE 5548 S PERRY AVE 5548 S LAFAYETTE AVE 5647 S WENTWORTH AVE 5548 S LAFAYETTE AVE 5647 S LAFAYETTE AVE 5647 S LAFAYETTE AVE 5631 S LAFAYETTE AVE 5631 S LAFAYETTE AVE 5647 S LAFAYETTE AVE 5631 S LAFAYETTE AVE 5647 S LAFAYETTE AVE 5647 S LAFAYETTE AVE 5648 S LAFAYETTE AVE 5647 S LAFAYETTE AVE 5647 S LAFAYETTE AVE 5648 S LAFAYETTE AVE 5647 S LAFAYETTE AVE 5657 S LAFAYETTE AVE 5658 S LAFAYETTE AVE 5659 S LAFAYETTE AVE 5162 S CALUMET AVE 5108 S PRINCETON AVE 5308 S INDIANA AVE 5316 S PRAIRIE AVE 5316 S PRAIRIE AVE 5334 S PRINCETON AVE 5335 S PRINCETON AVE 5335 S PRINCETON AVE 5336 S PRAIRIE AVE 5337 S PRAIRIE AVE 5338 S PRINCETON AVE 5338 S PRINCETON AVE 5337 S PRAIRIE AVE 5360 S WABASH AVE 5316 S WABASH AVE | Owned by City Ow | RM-5 RM-5 RM-5 RM-5 RM-5 RM-5 RM-5 RM-5 | 3 GRAND BOULEVARD 3 FULLER PARK 3 FULLER PARK 3 FULLER PARK 3 WASHINGTON PARK 4 WASHINGTON PARK 5 WASHINGTON PARK 5 WASHINGTON PARK 6 GRAND BOULEVARD 7 GRAND BOULEVARD 8 GRAND BOULEVARD 9 GRAND BOULEVARD 9 GRAND BOULEVARD 1 GRAND BOULEVARD 1 GRAND BOULEVARD 1 GRAND BOULEVARD 2 GRAND BOULEVARD 3 WASHINGTON PARK 4 FULLER PARK 5 FULLER PARK 5 FULLER PARK 6 GRAND BOULEVARD 7 GRAND BOULEVARD 7 GRAND BOULEVARD 8 GRAND BOULEVARD 9 GRAND BOULEVARD 9 GRAND BOULEVARD 1 GRAND BOULEVARD 2 GRAND BOULEVARD 3 FULLER PARK 3 GRAND BOULEVARD 4 GRAND BOULEVARD 5 FULLER PARK 6 GRAND BOULEVARD 7 GRAND BOULEVARD 8 GRAND BOULEVARD 9 GRAND | Partially Verified Unverified - Verified - Verified - Verified - Verified - Unverified - Unverif | 4/2/2004 |

| 20-03-422-023-0000 | 4644 S VINCENNES AVE | Owned by City | - | RM-5 | 3 GRAND BOULEVARD | Partially Verified | - | - |
|------------------------------------------|------------------------------------------------------------|--------------------------------|--------|-----------------|----------------------------------------|----------------------------------|------------|------------------------------|
| 20-10-312-025-0000 | 5338 S CALUMET AVE | , , | - | RM-5 | 3 WASHINGTON PARK | Verified | | 2/3/1975 - |
| 20-10-121-031-0000 20-04-206-039-0000 | 5036 S PRAIRIE AVE 3936 S DEARBORN ST | Owned by City Owned by City | - | RM-5 PD 1143 | 3 GRAND BOULEVARD 3 GRAND BOULEVARD | Verified Partially Verified | _ | 4/10/1977 - |
| 20-03-116-016-0000 | 4116 S CALUMET AVE | Owned by City | - | RM-5 | 3 GRAND BOULEVARD | Unverified | - | _ |
| 20-03-121-024-0000 | 4216 S PRAIRIE AVE | | - | RM-5 | 3 GRAND BOULEVARD | Unverified | - | - |
| 20-03-316-001-0000 | 4503 S PRAIRIE AVE | Owned by City | - | RM-5 | 3 GRAND BOULEVARD | Unverified | - | = |
| 20-03-322-011-0000 20-04-216-001-0000 | 4635 S PRAIRIE AVE 4005 S DEARBORN ST | Owned by City Owned by City | - Y | RM-5 RT-4 | 3 GRAND BOULEVARD 3 GRAND BOULEVARD | Unverified Partially Verified | 10/11/1890 | - |
| 20-03-400-020-0000 | 447 E 43RD ST | Owned by City | - | B3-3 | 3 GRAND BOULEVARD | Partially Verified | 10/11/1890 | 4/19/1999 - |
| 20-03-116-026-0000 | 4142 S CALUMET AVE | Owned by City | - | RM-5 | 3 GRAND BOULEVARD | Unverified | - | - |
| 20-04-223-047-0000 | 4156 S WENTWORTH AVE | Owned by City | - | RS-3 | 3 FULLER PARK | Partially Verified | - | = |
| 20-03-122-028-0000 20-04-216-002-0000 | 4210 S CALUMET AVE 4007 S DEARBORN ST | Owned by City | - V | RM-5 RT-4 | 3 GRAND BOULEVARD | Unverified | - | - |
| 20-03-423-028-0000 | 514 E 46TH PL | Owned by City Owned by City | Υ - | RM-5 | 3 GRAND BOULEVARD 3 GRAND BOULEVARD | Unverified Verified | - | 11/21/1985 - |
| 20-10-304-002-0000 | 5107 S INDIANA AVE | Owned by City | - | B3-3 | 3 WASHINGTON PARK | Verified | | 8/30/2000 - |
| 20-09-219-024-0000 | 5000 S WELLS ST | Owned by City | - | B1-1 | 3 FULLER PARK | Verified | | 11/1/2000 - |
| 20-10-200-014-0000 | 451 E 47TH ST | | - | B1-5 | 3 GRAND BOULEVARD | Verified | | 10/22/1996 - |
| 20-04-407-044-0000 20-03-101-010-0000 | 4347 S SHIELDS AVE 3921 S WABASH AVE | Owned by City Owned by City | - | RS-3 RM-6 | 3 FULLER PARK 3 GRAND BOULEVARD | Verified Verified | | 11/24/2003 - 12/11/1986 - |
| 20-09-416-068-0000 | 5428 S PRINCETON AVE | Owned by City | _ | RS-3 | 3 FULLER PARK | Partially Verified | | 11/8/1973 - |
| 20-03-408-026-0000 | 540 E 44TH PL | Owned by City | - | RT-4 | 3 GRAND BOULEVARD | Partially Verified | - | - |
| 20-16-202-011-0000 | 5543 S PRINCETON AVE | Owned by City | - | RS-3 | 3 ENGLEWOOD | Verified | | 1/10/2006 - |
| 20-16-206-082-0000 20-16-207-015-0000 | 5648 S LAFAYETTE AVE 5541 S LAFAYETTE AVE | Owned by City Owned by City | - | RS-3 RS-3 | 3 WASHINGTON PARK 3 WASHINGTON PARK | Unverified Unverified | - | |
| 20-03-415-017-0000 | 445 E 45TH PL | Owned by City | _ | RM-5 | 3 GRAND BOULEVARD | Unverified | _ | _ |
| 20-04-406-023-0000 | 4334 S SHIELDS AVE | Owned by City | - | RS-3 | 3 FULLER PARK | Unverified | - | - |
| 20-04-406-047-0000 | 4358 S SHIELDS AVE | Owned by City | - | RS-3 | 3 FULLER PARK | Unverified | - | = |
| 17-34-316-005-0000 | 3729 S INDIANA AVE | Owned by City Owned by City | - | RM-5 | 3 DOUGLAS 3 GRAND BOULEVARD | Unverified | - | = |
| 20-03-104-026-0000 17-34-323-012-0000 | 3910 S CALUMET AVE 3801 S MICHIGAN AVE | Owned by City Owned by City | - | M1-3 C1-3 | 3 DOUGLAS | Unverified Unverified | - | - |
| 17-34-321-023-0000 | 3806 S WABASH AVE | Owned by City | - | RM-5 | 3 DOUGLAS | Verified | | 12/23/1987 - |
| 17-34-323-062-0000 | 3755 S MICHIGAN AVE | Owned by City | - | C1-3 | 3 DOUGLAS | Unverified | - | - |
| 20-03-222-010-0000 | 421 E 42ND PL | Owned by City | - | RM-5 | 3 GRAND BOULEVARD | Unverified | - | - |
| 17-34-306-029-0000 17-34-306-031-0000 | 3644 S WABASH AVE 3650 S WABASH AVE | Owned by City Owned by City | - | RM-5 RM-5 | 3 DOUGLAS 3 DOUGLAS | Unverified Unverified | - | = |
| 20-03-409-002-0000 | 513 E 44TH PL | Owned by City | - | RM-5 | 3 GRAND BOULEVARD | Unverified | - | - |
| 17-34-307-007-0000 | 67 E 36TH PL | Owned by City | - | C1-3 | 3 DOUGLAS | Unverified | - | - |
| 17-34-308-013-0000 | 3669 S MICHIGAN AVE | | - | C1-3 | 3 DOUGLAS | Unverified | - | = |
| 20-09-201-033-0000 20-09-201-047-0000 | 4801 S SHIELDS AVE | Owned by City | - | RS-3 | 3 FULLER PARK | Unverified | - | - |
| 20-10-202-009-0000 | 4730 S PRINCETON AVE 4739 S FORRESTVILLE AVE | Owned by City Owned by City | - | RS-3 RM-5 | 3 FULLER PARK 3 GRAND BOULEVARD | Unverified Unverified | - | - |
| 20-10-114-010-0000 | 4937 S MICHIGAN AVE | | - | RM-5 | 3 GRAND BOULEVARD | Unverified | - | = |
| 20-10-121-008-0000 | 215 E 50TH ST | Owned by City | - | RM-5 | 3 GRAND BOULEVARD | Unverified | - | - |
| 20-10-123-003-0000 | 5009 S CALUMET AVE | | - | RM-5 | 3 GRAND BOULEVARD | Unverified | - | - |
| 20-10-103-029-0000 20-10-305-059-0000 | 4752 S PRAIRIE AVE 5216 S CALUMET AVE | Owned by City Owned by City | - | RM-5 RM-5 | 3 GRAND BOULEVARD 3 WASHINGTON PARK | Unverified Unverified | - | - |
| 20-09-416-014-0000 | 5343 S SHIELDS AVE | Owned by City | - | RS-3 | 3 FULLER PARK | Unverified | - | - |
| 20-10-310-004-0000 | 5319 S MICHIGAN AVE | Owned by City | - | RM-5 | 3 WASHINGTON PARK | Unverified | - | - |
| 20-09-218-025-0000 | 5012 S PRINCETON AVE | Owned by City | - | RS-3 | 3 FULLER PARK | Unverified | - | = |
| 20-10-208-015-0000 20-10-300-053-0000 | 429 E 48TH PL 5152 S WABASH AVE | Owned by City Owned by City | - | RM-5 RT-4 | 3 GRAND BOULEVARD 3 WASHINGTON PARK | Unverified Unverified | - | - |
| 20-10-312-018-0000 | 5300 S CALUMET AVE | Owned by City | - | RM-5 | 3 WASHINGTON PARK | Unverified | - | - |
| 20-10-301-064-0000 | 5119 S WABASH AVE | Owned by City | - | RT-4 | 3 WASHINGTON PARK | Unverified | - | - |
| 20-10-302-031-0000 | 5160 S INDIANA AVE | Owned by City | - | RM-5 | 3 WASHINGTON PARK | Unverified | - | - |
| 20-10-313-001-0000 | 5305 S CALUMET AVE | Owned by City | - | RM-5 | 3 WASHINGTON PARK 3 WASHINGTON PARK | Unverified | - | - |
| 20-09-422-093-0000 20-10-304-036-0000 | 5407 S FEDERAL ST 5160 S PRAIRIE AVE | Owned by City Owned by City | - | RS-3 RM-5 | 3 WASHINGTON PARK | Unverified Unverified | - | - |
| 20-10-305-010-0000 | 5151 S PRAIRIE AVE | Owned by City | - | RM-5 | 3 WASHINGTON PARK | Unverified | - | = |
| 20-10-305-012-0000 | 5155 S PRAIRIE AVE | Owned by City | - | RM-5 | 3 WASHINGTON PARK | Unverified | - | - |
| 20-03-316-031-0000 | 4523 S PRAIRIE AVE | Owned by City | - | RM-5 | 3 GRAND BOULEVARD | Verified | | 4/22/1969 - |
| 20-03-316-023-0000 20-03-317-007-0000 | 4534 S CALUMET AVE 4523 S CALUMET AVE | Owned by City Owned by City | - | RM-5 RM-5 | 3 GRAND BOULEVARD 3 GRAND BOULEVARD | Unverified Unverified | - | |
| 20-03-320-020-0000 | 4626 S INDIANA AVE | Owned by City | _ | RM-5 | 3 GRAND BOULEVARD | Unverified | - | - |
| 20-03-110-017-0000 | 4012 S CALUMET AVE | Owned by City | - | RM-5 | 3 GRAND BOULEVARD | Unverified | - | - |
| 20-03-111-010-0000 | 4045 S CALUMET AVE | Owned by City | - | RM-5 | 3 GRAND BOULEVARD | Unverified | - | - |
| 20-04-415-015-0000 | 4465 S SHIELDS AVE | Owned by City | - | RS-3 | 3 FULLER PARK | Verified | | 7/10/1974 - |
| 20-03-315-017-0000 20-03-121-035-0000 | 4549 S INDIANA AVE 4248 S PRAIRIE AVE | Owned by City Owned by City | - | RM-5 RM-5 | 3 GRAND BOULEVARD 3 GRAND BOULEVARD | Unverified Unverified | - | - |
| 20-03-123-009-0000 | 4223 S CALUMET AVE | Owned by City | - | RM-5 | 3 GRAND BOULEVARD | Unverified | - | = |
| 20-03-314-017-0000 | 4500 S INDIANA AVE | Owned by City | - | RM-5 | 3 GRAND BOULEVARD | Unverified | - | - |
| 20-03-304-013-0000 | 4329 S PRAIRIE AVE | Owned by City | - | RM-5 | 3 GRAND BOULEVARD | Unverified | - | - |
| 20-03-120-014-0000 20-03-422-007-0000 | 4200 S INDIANA AVE 429 E 46TH PL | Owned by City Owned by City | - | RM-6 RM-5 | 3 GRAND BOULEVARD 3 GRAND BOULEVARD | Unverified Unverified | - | - |
| 20-03-422-017-0000 | 420 E 47TH ST | Owned by City | _ | B3-3 | 3 GRAND BOULEVARD | Unverified | - | - |
| 20-03-118-005-0000 | 4229 S STATE ST | Owned by City | - | M1-2 | 3 GRAND BOULEVARD | Unverified | - | - |
| 20-03-422-030-0000 | 4652 S VINCENNES AVE | Owned by City | - | C2-1 | 3 GRAND BOULEVARD | Partially Verified | - | - |
| 20-09-219-049-0000 | 236 W 51ST ST | Owned by City | - | B1-1 | 3 FULLER PARK | Verified | | 9/27/2002 - |
| 20-03-401-018-0000 20-03-101-005-0000 | 4341 S VINCENNES AVE 3950 S MICHIGAN AVE | Owned by City Owned by City | - | RM-5 M1-3 | 3 GRAND BOULEVARD 3 GRAND BOULEVARD | Verified Verified | | 11/2/1999 - 1/14/1988 - |
| 20-03-113-004-0000 | 4111 S WABASH AVE | Owned by City | - | RM-5 | 3 GRAND BOULEVARD | Partially Verified | - | - |
| 20-10-311-003-0000 | 215 E 53RD ST | Owned by City | - | RM-5 | 3 WASHINGTON PARK | Verified | | 4/11/1995 - |
| 20-10-110-027-0000 | 4848 S CALUMET AVE | Owned by City | - | RM-5 | 3 GRAND BOULEVARD | Verified | | 9/22/1980 - |
| 20-10-301-061-0000 20-09-211-034-0000 | 5145 S WABASH AVE 4910 S PRINCETON AVE | Owned by City Owned by City | - | RT-4 RS-3 | 3 WASHINGTON PARK 3 FULLER PARK | Verified Verified | | 8/30/2000 - 1/31/2005 - |
| 20-16-204-031-0000 | 5651 S WENTWORTH AVE | Owned by City | _ | B3-1 | 3 ENGLEWOOD | Unverified | - | 1/31/2003 - |
| 20-16-206-056-0000 | 5530 S LAFAYETTE AVE | Owned by City | - | RS-3 | 3 WASHINGTON PARK | Unverified | = | = |
| 20-04-406-029-0000 | 4350 S SHIELDS AVE | Owned by City | - | RS-3 | 3 FULLER PARK | Unverified | - | - |
| 20-03-104-034-0000 | 311 E PERSHING RD | Owned by City | - | B3-3 | 3 GRAND BOULEVARD | Unverified | - | - |
| 20-03-222-011-0000 20-03-222-021-0000 | 423 E 42ND PL 447 E 42ND PL | Owned by City Owned by City | - | RM-5 RM-5 | 3 GRAND BOULEVARD 3 GRAND BOULEVARD | Unverified Unverified | - | - |
| 17-34-306-032-0000 | 3652 S WABASH AVE | Owned by City | - | RM-5 | 3 DOUGLAS | Unverified | - | - |
| 17-34-306-048-0000 | 14 E 37TH ST | Owned by City | - | C2-3 | 3 DOUGLAS | Unverified | - | - |
| 17-34-309-011-0000 | 3519 S INDIANA AVE | Owned by City | - | C1-3 | 3 DOUGLAS | Unverified | - | - |
| 20-03-414-031-0000 20-10-123-020-0000 | 4512 S VINCENNES AVE 5022 S DR MARTIN LUTHER KING JR DR | Owned by City Owned by City | - | RM-5 B3-3 | 3 GRAND BOULEVARD 3 GRAND BOULEVARD | Unverified Unverified | = | = |
| 20-10-123-020-0000 | 4727 S FORRESTVILLE AVE | Owned by City Owned by City | - | B3-3 RM-5 | 3 GRAND BOULEVARD | Unverified | _ | - |
| 20-09-201-007-0000 | 309 W 47TH ST | Owned by City | - | C1-2 | 3 FULLER PARK | Partially Verified | - | - |
| 20-10-117-010-0000 | 4937 S CALUMET AVE | Owned by City | - | RM-5 | 3 GRAND BOULEVARD | Unverified | - | - |
| 20-10-122-006-0000 | 5031 S PRAIRIE AVE | Owned by City | - | RM-5 | 3 GRAND BOULEVARD | Unverified | - | - |
| 20-09-400-006-0000 | 313 W 51ST ST | Owned by City | | RS-3 | 3 FULLER PARK | Unverified | | - |
| | | | | | | | | |

| 20-10-307-012-0000 | 5345 S STATE ST | Owned by City | - | M1-2 | 3 WASHINGTON PARK | Unverified | |
|------------------------------------------|------------------------------------------------------------|--------------------------------|---|----------------|----------------------------------------|------------------------------------------|----------------------------|
| 20-09-414-048-0000 | 346 W 54TH PL | Owned by City | - | RS-3 | 3 FULLER PARK | Unverified | - |
| 20-09-416-006-0000 | 5319 S SHIELDS AVE | Owned by City | - | RS-3 | 3 FULLER PARK | Unverified | - |
| 20-09-416-018-0000 20-09-416-046-0000 | 5355 S SHIELDS AVE 5324 S PRINCETON AVE | Owned by City Owned by City | - | RS-3 RS-3 | 3 FULLER PARK 3 FULLER PARK | Unverified Unverified | |
| 20-09-211-003-0000 | 321 W 48TH PL | Owned by City | - | RS-3 | 3 FULLER PARK | Unverified | _ |
| 20-10-310-051-0000 | 5420 S INDIANA AVE | Owned by City | - | RM-5 | 3 WASHINGTON PARK | Unverified | - |
| 20-10-109-021-0000 | 4826 S PRAIRIE AVE | Owned by City | - | RM-5 | 3 GRAND BOULEVARD | Unverified | - |
| 20-09-417-040-0000 | 5306 S WELLS ST | Owned by City | - | RS-3 | 3 FULLER PARK | Unverified | - |
| 20-10-312-009-0000 20-10-312-019-0000 | 5329 S PRAIRIE AVE 5312 S CALUMET AVE | Owned by City Owned by City | - | RM-5 RM-5 | 3 WASHINGTON PARK 3 WASHINGTON PARK | Unverified Unverified | - |
| 20-10-302-003-0000 | 5121 S MICHIGAN AVE | Owned by City | - | RM-5 | 3 WASHINGTON PARK | Unverified | - |
| 20-15-103-015-0000 | 224 E 55TH PL | Owned by City | - | B1-2 | 3 WASHINGTON PARK | Unverified | - |
| 20-10-100-027-0000 | 4722 S WABASH AVE | Owned by City | - | RT-4 | 3 GRAND BOULEVARD | Unverified | - |
| 20-10-101-005-0000 | 4715 S WABASH AVE | Owned by City | - | B3-2 | 3 GRAND BOULEVARD | Unverified | - |
| 20-10-314-005-0000 | 5417 S INDIANA AVE 5109 S INDIANA AVE | Owned by City Owned by City | - | RM-5 RM-5 | 3 WASHINGTON PARK 3 WASHINGTON PARK | Unverified Unverified | |
| 20-10-304-048-0000 | 5240 S PRAIRIE AVE | Owned by City | _ | RM-5 | 3 WASHINGTON PARK | Unverified | - |
| 20-10-305-011-0000 | 5153 S PRAIRIE AVE | Owned by City | - | RM-5 | 3 WASHINGTON PARK | Unverified | - |
| 20-10-305-013-0000 | 5157 S PRAIRIE AVE | Owned by City | - | RM-5 | 3 WASHINGTON PARK | Unverified | - |
| 20-10-312-026-0000 | 5342 S CALUMET AVE | Owned by City | - | RM-5 | 3 WASHINGTON PARK | Verified | 8/3/1977 - |
| 20-03-209-059-0000 20-03-122-018-0000 | 4016 S VINCENNES AVE 4237 S PRAIRIE AVE | Owned by City Owned by City | - | RT-4 RM-5 | 3 GRAND BOULEVARD 3 GRAND BOULEVARD | Unverified Unverified | - |
| 20-03-122-018-0000 | 4627 S PRAIRIE AVE | Owned by City | - | RM-5 | 3 GRAND BOULEVARD | Unverified | |
| 20-03-322-014-0000 | 4647 S PRAIRIE AVE | Owned by City | - | RM-5 | 3 GRAND BOULEVARD | Unverified | - |
| 20-03-322-017-0000 | 4600 S CALUMET AVE | Owned by City | - | RM-5 | 3 GRAND BOULEVARD | Unverified | - |
| 20-03-116-015-0000 | 4114 S CALUMET AVE | Owned by City | - | RM-5 | 3 GRAND BOULEVARD | Unverified | - |
| 20-03-306-002-0000 | 4405 S STATE ST | Owned by City | - | C1-2 RM-5 | 3 GRAND BOULEVARD 3 GRAND BOULEVARD | Unverified | - |
| 20-03-304-021-0000 20-03-304-022-0000 | 4351 S PRAIRIE AVE 4353 S PRAIRIE AVE | Owned by City Owned by City | - | RM-5 | 3 GRAND BOULEVARD | Unverified Unverified | |
| 20-03-110-012-0000 | 5047 S PRAIRIE AVE | Owned by City | - | B3-3 | 3 GRAND BOULEVARD | Verified | 11/8/1971 - |
| 20-10-301-043-0000 | 5144 S MICHIGAN AVE | Owned by City | - | RM-5 | 3 WASHINGTON PARK | Verified | 1/19/1995 - |
| 20-04-206-041-0000 | 3947 S DEARBORN ST | Owned by City | - | PD 1143 | 3 GRAND BOULEVARD | Partially Verified | - |
| 20-04-417-021-0000 | 4442 S WENTWORTH AVE | Owned by City | - | B3-1 | 3 FULLER PARK | Verified | 12/18/1997 - |
| 20-09-219-031-0000 20-03-409-025-0000 | 5018 S WELLS ST 4444 S ST LAWRENCE AVE | Owned by City Owned by City | - | B1-1 RT-4 | 3 FULLER PARK 3 GRAND BOULEVARD | Verified Verified | 1/25/2005 - 4/21/1975 - |
| 20-03-423-021-0000 | 539 E 46TH ST | Owned by City | - | RT-4 | 3 GRAND BOULEVARD | Verified | 2/3/1975 - |
| 20-03-501-013-6003 | 201 E 40TH ST | Owned by City | - | RM-5 | 3 GRAND BOULEVARD | Verified | 9/3/1986 - |
| 20-16-202-039-0000 | 5655 S PRINCETON AVE | Owned by City | - | RS-3 | 3 ENGLEWOOD | Unverified | |
| 20-16-204-051-0000 | 5624 S LA SALLE ST | Owned by City | - | RS-3 | 3 ENGLEWOOD | Unverified | - |
| 20-16-204-052-0000 | 5626 S LA SALLE ST | Owned by City | - | RS-3 | 3 ENGLEWOOD | Unverified | - |
| 20-16-205-040-0000 17-22-105-018-0000 | 5614 S PERRY AVE 1349 S MICHIGAN AVE | Owned by City Owned by City | - | RS-3 PD 499 | 3 WASHINGTON PARK 3 NEAR SOUTH SIDE | Unverified Unverified | - |
| 20-16-207-022-0000 | 5607 S LAFAYETTE AVE | Owned by City | - | RS-3 | 3 WASHINGTON PARK | Unverified | |
| 20-03-415-014-0000 | 437 E 45TH PL | Owned by City | - | RM-5 | 3 GRAND BOULEVARD | Unverified | - |
| 20-03-107-022-0000 | 4009 S WABASH AVE | Owned by City | - | M1-3 | 3 GRAND BOULEVARD | Unverified | - |
| 17-34-323-013-0000 | 3803 S MICHIGAN AVE | Owned by City | - | C1-3 | 3 DOUGLAS | Unverified | - |
| 17-34-303-016-0000 20-03-407-035-0000 | 10 E 36TH PL 4426 S VINCENNES AVE | Owned by City Owned by City | - | C1-3 RM-5 | 3 DOUGLAS 3 GRAND BOULEVARD | Unverified Unverified | - |
| 17-34-306-021-0000 | 27 E 36TH PL | Owned by City | - | RM-5 | 3 DOUGLAS | Unverified | |
| 17-34-306-023-0000 | 31 E 36TH PL | Owned by City | - | RM-5 | 3 DOUGLAS | Unverified | _ |
| 17-34-306-040-0000 | 3668 S WABASH AVE | Owned by City | - | RM-5 | 3 DOUGLAS | Unverified | - |
| 20-03-401-037-0000 | 4338 S FORRESTVILLE AVE | Owned by City | - | RT-4 | 3 GRAND BOULEVARD | Unverified | - |
| 20-09-201-026-0000 | 4753 S SHIELDS AVE | Owned by City | - | RS-3 | 3 FULLER PARK | Unverified | - |
| 20-09-201-029-0000 20-09-201-049-0000 | 4759 S SHIELDS AVE 4736 S PRINCETON AVE | Owned by City Owned by City | - | RS-3 RS-3 | 3 FULLER PARK 3 FULLER PARK | Unverified Unverified | - |
| 20-10-202-017-0000 | 4726 S ST LAWRENCE AVE | Owned by City | - | RM-5 | 3 GRAND BOULEVARD | Unverified | |
| 20-10-115-004-0000 | 4930 S PRAIRIE AVE | Owned by City | - | RM-5 | 3 GRAND BOULEVARD | Unverified | - |
| 20-10-104-013-0000 | 4757 S PRAIRIE AVE | Owned by City | - | RM-5 | 3 GRAND BOULEVARD | Unverified | - |
| 20-10-104-022-0000 | 4730 S CALUMET AVE | Owned by City | - | RM-5 | 3 GRAND BOULEVARD | Unverified | - |
| 20-10-306-024-0000 20-10-307-023-0000 | 5217 S CALUMET AVE 5326 S WABASH AVE | Owned by City Owned by City | - | RM-5 RT-4 | 3 WASHINGTON PARK 3 WASHINGTON PARK | Unverified Unverified | - |
| 20-09-414-049-0000 | 346 W 54TH PL | Owned by City | - | RS-3 | 3 FULLER PARK | Unverified | |
| 20-09-416-047-0000 | 5328 S PRINCETON AVE | Owned by City | - | RS-3 | 3 FULLER PARK | Unverified | _ |
| 20-10-311-007-0000 | 5323 S INDIANA AVE | Owned by City | - | RM-5 | 3 WASHINGTON PARK | Unverified | - |
| 20-10-311-021-0000 | 5318 S PRAIRIE AVE | Owned by City | - | RM-5 | 3 WASHINGTON PARK | Unverified | |
| 20-10-113-014-0000 20-09-218-036-0000 | 4937 S WABASH AVE 5040 S PRINCETON AVE | Owned by City | - | RT-4 RS-3 | 3 GRAND BOULEVARD 3 FULLER PARK | Unverified Unverified | - |
| 20-09-219-002-0000 | 5005 S PRINCETON AVE | Owned by City Owned by City | - | RS-3 | 3 FULLER PARK | Unverified | |
| 20-09-219-011-0000 | 5025 S PRINCETON AVE | Owned by City | - | RS-3 | 3 FULLER PARK | Unverified | _ |
| 20-10-301-015-0000 | 5155 S WABASH AVE | Owned by City | - | RT-4 | 3 WASHINGTON PARK | Unverified | - |
| 20-10-313-005-0000 | 5327 S CALUMET AVE | Owned by City | - | RM-5 | 3 WASHINGTON PARK | Unverified | - |
| 20-09-422-063-0000 20-09-422-075-0000 | 5410 S DEARBORN ST | Owned by City | - | RS-3 RS-3 | 3 WASHINGTON PARK | Unverified | - |
| 20-10-314-002-0000 | 5440 S DEARBORN ST 215 E 54TH ST | Owned by City Owned by City | - | RS-3 RM-5 | 3 WASHINGTON PARK 3 WASHINGTON PARK | Unverified Unverified | |
| 20-10-119-008-0000 | 5019 S WABASH AVE | Owned by City | - | RT-4 | 3 GRAND BOULEVARD | Partially Verified | - |
| 20-03-418-044-0000 | 620 E 46TH ST | Owned by City | - | RT-4 | 3 GRAND BOULEVARD | Partially Verified | |
| 20-03-122-034-0000 | 4224 S CALUMET AVE | Owned by City | - | RM-5 | 3 GRAND BOULEVARD | Partially Verified | - |
| 20-10-314-017-0000 | 5414 S PRAIRIE AVE | Owned by City | - | RM-5 | 3 WASHINGTON PARK | Partially Verified | - |
| 20-09-410-014-0000 20-10-104-023-0000 | 5231 S PRINCETON AVE 4732 S CALUMET AVE | Owned by City Owned by City | - | RS-3 RM-5 | 3 FULLER PARK 3 GRAND BOULEVARD | Unverified Partially Verified | - |
| 20-10-104-023-0000 | 5030 S CALUMET AVE | Owned by City | - | RM-5 | 3 GRAND BOULEVARD | Partially Verified | |
| 20-03-106-034-0000 | 4033 S STATE ST | Owned by City | - | M1-2 | 3 GRAND BOULEVARD | Unverified | _ |
| 20-10-314-015-0000 | 5408 S PRAIRIE AVE | Owned by City | - | RM-5 | 3 WASHINGTON PARK | Partially Verified | - |
| 17-34-318-007-0000 | 3719 S GILES AVE | Owned by City | - | RM-5 | 3 DOUGLAS | Partially Verified | - |
| 20-03-200-006-0000 20-16-206-081-0000 | 3921 S DR MARTIN LUTHER KING JR DR 5642 S LAFAYETTE AVE | Owned by City Owned by City | - | RM-5 RS-3 | 3 GRAND BOULEVARD 3 WASHINGTON PARK | Partially Verified Unverified | |
| 17-34-313-009-0000 | 3708 S WABASH AVE | Owned by City | _ | RM-5 | 3 DOUGLAS | Partially Verified | |
| 20-10-311-019-0000 | 5310 S PRAIRIE AVE | Owned by City | - | RM-5 | 3 WASHINGTON PARK | Partially Verified | - |
| 20-03-401-036-0000 | 4336 S FORRESTVILLE AVE | Owned by City | - | RT-4 | 3 GRAND BOULEVARD | Partially Verified | - |
| 20-10-305-046-0000 | 5246 S CALUMET AVE | Owned by City | - | RM-5 | 3 WASHINGTON PARK | Partially Verified | - |
| 20-16-205-015-0000 | 5631 S LA SALLE ST | Owned by City | - | M1-1 RM-5 | 3 ENGLEWOOD 3 GRAND BOLLEVARD | Unverified Partially Verified | - |
| 20-03-222-020-0000 20-03-109-041-0000 | 445 E 42ND PL 4052 S PRAIRIE AVE | Owned by City Owned by City | - | RM-5 RM-5 | 3 GRAND BOULEVARD 3 GRAND BOULEVARD | Partially Verified Partially Verified | |
| 20-03-302-020-0000 | 4344 S INDIANA AVE | Owned by City | - | RM-5 | 3 GRAND BOULEVARD | Unverified | - |
| 20-09-310-002-0000 | 5203 S UNION AVE | Owned by City | - | RS-3 | 3 NEW CITY | Unverified | - |
| 20-09-302-014-0000 | 5135 S UNION AVE | Owned by City | - | RS-3 | 3 NEW CITY | Partially Verified | - |
| 20-16-205-047-0000 | 5632 S PERRY AVE | Owned by City | - | RS-3 B3-3 | 3 WASHINGTON PARK | Partially Verified | - |
| 20-03-303-027-0000 20-09-212-033-0000 | 221 E 43RD ST 4955 S PRINCETON AVE | Owned by City Owned by City | - | B3-3 RS-3 | 3 GRAND BOULEVARD 3 FULLER PARK | Unverified Unverified | |
| 20-03-106-016-0000 | 4008 S WABASH AVE | Owned by City | - | RM-5 | 3 GRAND BOULEVARD | Partially Verified | - |
| | | | | | | | |
| | | | | | | | |

| 20-04-222-069-0000 | 4248 S WELLS ST | Owned by City - | RS-3 | 3 FULLER PARK | Unverified - | - |
|----------------------------------------------------------------|---------------------------------------------------------------------------------------------------|-------------------------------------------------------|----------------------|---------------------------------------------------|--------------------------------------------------------------------------------------------------------------------------------------------------------------------------------------------------------------------------------------------------------------------------------------------------------------------------------------------------------------------------------------------------------------------------------------------------------------------------------------------------------------------------------------------------------------------------------------------------------------------------------------------------------------------------------------------------------------------------------------------------------------------------------------------------------------------------------------------------------------------------------------------------------------------------------------------------------------------------------------------------------------------------------------------------------------------------------------------------------------------------------------------------------------------------------------------------------------------------------------------------------------------------------------------------------------------------------------------------------------------------------------------------------------------------------------------------------------------------------------------------------------------------------------------------------------------------------------------------------------------------------------------------------------------------------------------------------------------------------------------------------------------------------------------------------------------------------------------------------------------------------------------------------------------------------------------------------------------------------------------------------------------------------------------------------------------------------------------------------------------------------|------------------|
| 20-16-206-073-0000 | 5620 S LAFAYETTE AVE | Owned by City - | RS-3 | 3 WASHINGTON PARK | Partially Verified - | - |
| 17-34-300-037-0000 | 3518 S WABASH AVE | Owned by City - | B3-3 | 3 DOUGLAS | Unverified - | - |
| 20-03-108-012-0000 | 4049 S MICHIGAN AVE | Owned by City - | RM-5 | 3 GRAND BOULEVARD | Unverified - | - |
| 20-10-312-014-0000 | 5345 S PRAIRIE AVE | Owned by City - | RM-5 | 3 WASHINGTON PARK | Partially Verified - | _ |
| 20-10-305-030-0000 | 5243 S PRAIRIE AVE | Owned by City - | RM-5 | 3 WASHINGTON PARK | Partially Verified - | |
| | | | | | | |
| 20-03-122-042-0000 | 4242 S CALUMET AVE | Owned by City - | RM-5 | 3 GRAND BOULEVARD | Partially Verified - | - |
| 20-15-104-011-0000 | 347 E GARFIELD BLVD | Owned by City - | B1-2 | 3 WASHINGTON PARK | Partially Verified - | - |
| 20-03-310-017-0000 | 4453 S PRAIRIE AVE | Owned by City - | RM-5 | 3 GRAND BOULEVARD | Partially Verified - | - |
| 20-03-304-025-0000 | 4310 S CALUMET AVE | Owned by City - | RM-5 | 3 GRAND BOULEVARD | Partially Verified - | - |
| 20-03-418-011-0000 | 629 E 45TH ST | Owned by City - | RT-4 | 3 GRAND BOULEVARD | Partially Verified - | - |
| 20-09-416-028-0000 | 5421 S SHIELDS AVE | Owned by City - | RS-3 | 3 FULLER PARK | Unverified - | - |
| 20-03-104-029-0000 | 3916 S CALUMET AVE | Owned by City - | M1-3 | 3 GRAND BOULEVARD | Unverified - | - |
| 20-09-318-026-0000 | 5304 S LOWE AVE | Owned by City - | RS-3 | 3 NEW CITY | Unverified - | _ |
| 20-10-100-037-0000 | 4724 S WABASH AVE | Owned by City - | RT-4 | 3 GRAND BOULEVARD | Partially Verified - | _ |
| 20-10-123-011-0000 | 5027 S CALUMET AVE | | RM-5 | 3 GRAND BOULEVARD | Partially Verified - | |
| | | Owned by City - | | 3 FULLER PARK | | - |
| 20-04-222-051-0000 | 4217 S PRINCETON AVE | Owned by City - | RS-3 | | Partially Verified - | - |
| 20-10-110-026-0000 | 4846 S CALUMET AVE | Owned by City - | RM-5 | 3 GRAND BOULEVARD | Partially Verified - | - |
| 20-09-417-015-0000 | 5339 S PRINCETON AVE | Owned by City - | RS-3 | 3 FULLER PARK | Partially Verified - | - |
| 20-16-205-013-0000 | 5607 S LA SALLE ST | Owned by City - | RS-3 | 3 ENGLEWOOD | Partially Verified - | - |
| 20-10-123-005-0000 | 5015 S CALUMET AVE | Owned by City - | RM-5 | 3 GRAND BOULEVARD | Partially Verified - | - |
| 17-27-108-002-0000 | 2313 S STATE ST | Owned by City - | DX-3 | 3 NEAR SOUTH SIDE | Partially Verified - | - |
| 20-16-206-053-0000 | 5524 S LAFAYETTE AVE | Owned by City - | RS-3 | 3 WASHINGTON PARK | Partially Verified - | - |
| 20-10-310-027-0000 | 5433 S MICHIGAN AVE | Owned by City - | RM-5 | 3 WASHINGTON PARK | Partially Verified - | _ |
| | | | RS-3 | | Unverified - | |
| 20-09-410-005-0000 | 5211 S PRINCETON AVE | Owned by City - | | 3 FULLER PARK | | - |
| 20-10-116-021-0000 | 4926 S CALUMET AVE | Owned by City - | POS-2 | 3 GRAND BOULEVARD | Partially Verified - | - |
| 20-09-410-020-0000 | 5247 S PRINCETON AVE | Owned by City - | RS-3 | 3 FULLER PARK | Unverified - | - |
| 20-04-223-027-0000 | 4232 S WELLS ST | Owned by City - | RS-3 | 3 FULLER PARK | Partially Verified - | - |
| 20-16-205-042-0000 | 5620 S PERRY AVE | Owned by City - | RS-3 | 3 WASHINGTON PARK | Partially Verified - | - |
| 20-03-310-018-0000 | 4457 S PRAIRIE AVE | Owned by City - | RM-5 | 3 GRAND BOULEVARD | Partially Verified - | - |
| 20-09-409-008-0000 | 320 W 53RD ST | Owned by City - | RS-3 | 3 FULLER PARK | Partially Verified - | _ |
| 20-16-205-014-0000 | 5619 S LA SALLE ST | Owned by City - | M1-1 | 3 ENGLEWOOD | Unverified - | _ |
| | | | | | | |
| 20-10-310-033-0000 | 5314 S INDIANA AVE | Owned by City - | RM-5 | 3 WASHINGTON PARK | Partially Verified - | - |
| 20-09-302-003-0000 | 5107 S UNION AVE | Owned by City - | RS-3 | 3 NEW CITY | Partially Verified - | - |
| 20-03-200-020-0000 | 513 E PERSHING RD | Owned by City - | B3-3 | 3 GRAND BOULEVARD | Partially Verified - | - |
| 20-09-319-015-0000 | 5337 S LOWE AVE | Owned by City - | RS-3 | 3 NEW CITY | Unverified - | - |
| 20-09-200-029-0000 | 4758 S SHIELDS AVE | Owned by City - | RS-3 | 3 FULLER PARK | Unverified - | - |
| 17-34-306-019-0000 | 23 E 36TH PL | Owned by City - | RM-5 | 3 DOUGLAS | Unverified - | _ |
| 20-09-401-013-0000 | 312 W 52ND ST | Owned by City - | RS-3 | 3 FULLER PARK | Unverified - | _ |
| | | | | 3 GRAND BOULEVARD | | |
| 20-03-321-011-0000 | 4641 S INDIANA AVE | Owned by City - | RM-5 | | Partially Verified - | - |
| 20-09-310-005-0000 | 5209 S UNION AVE | Owned by City - | RS-3 | 3 NEW CITY | Partially Verified - | - |
| 20-03-118-004-0000 | 4215 S STATE ST | Owned by City - | M1-2 | 3 GRAND BOULEVARD | Unverified - | - |
| 20-16-204-055-0000 | 5632 S LA SALLE ST | Owned by City - | RS-3 | 3 ENGLEWOOD | Unverified - | - |
| 20-03-320-016-0000 | 4610 S INDIANA AVE | Owned by City - | RM-5 | 3 GRAND BOULEVARD | Partially Verified - | - |
| 20-03-222-030-0000 | 444 E 43RD ST | Owned by City - | B3-3 | 3 GRAND BOULEVARD | Partially Verified - | - |
| 20-09-319-039-0000 | 5312 S WALLACE ST | Owned by City - | RS-3 | 3 NEW CITY | Unverified - | _ |
| 20-03-310-026-0000 | 4442 S CALUMET AVE | Owned by City - | RM-5 | 3 GRAND BOULEVARD | Partially Verified - | _ |
| 20-03-109-037-0000 | 220 E 41ST ST | Owned by City - | RM-5 | 3 GRAND BOULEVARD | Partially Verified - | |
| 20-03-421-030-0000 | 4010 S VINCENNES AVE | Owned by City - | RT-4 | 3 GRAND BOULEVARD | Partially Verified - | |
| | | | | | | |
| 20-09-410-023-0000 | 5253 S PRINCETON AVE | Owned by City - | RS-3 | 3 FULLER PARK | Partially Verified - | - |
| 20-09-200-039-0000 | 324 W 48TH PL | Owned by City - | RS-3 | 3 FULLER PARK | Partially Verified - | - |
| 20-09-201-040-0000 | 4712 S PRINCETON AVE | Owned by City - | RS-3 | 3 FULLER PARK | Partially Verified - | - |
| 20-09-416-056-0000 | 5358 S PRINCETON AVE | Owned by City - | RS-3 | 3 FULLER PARK | Unverified - | - |
| 20-03-422-005-0000 | 425 E 46TH PL | Owned by City - | RM-5 | 3 GRAND BOULEVARD | Partially Verified - | - |
| 20-10-312-020-0000 | 5318 S CALUMET AVE | Owned by City - | RM-5 | 3 WASHINGTON PARK | Partially Verified - | _ |
| 20-03-116-027-0000 | 4144 S CALUMET AVE | Owned by City - | RM-5 | 3 GRAND BOULEVARD | Partially Verified - | _ |
| 17-27-108-001-0000 | 2311 S STATE ST | Owned by City - | DX-3 | 3 NEAR SOUTH SIDE | Partially Verified - | |
| 20-10-123-024-0000 | 5031 S CALUMET AVE | | RM-5 | 3 GRAND BOULEVARD | | |
| 17-34-326-046-0000 | | Owned by City - | B3-3 | 3 DOUGLAS | Partially Verified - | |
| | 306 E PERSHING RD | Owned by City - | | | Partially Verified - | - |
| 20-04-443-035-0000 | 131 W 46TH PL | Owned by City - | M1-2 | 3 FULLER PARK | Partially Verified - | - |
| 20-09-422-047-0000 | 5400 S FEDERAL ST | Owned by City - | M1-2 | 3 WASHINGTON PARK | Partially Verified - | - |
| 20-09-400-018-0000 | 5112 S PRINCETON AVE | Owned by City - | RS-3 | 3 FULLER PARK | Partially Verified - | - |
| 20-09-201-034-0000 | 4803 S SHIELDS AVE | Owned by City - | RS-3 | 3 FULLER PARK | Partially Verified - | - |
| 17-34-313-006-0000 | 13 E 37TH ST | Owned by City - | C1-3 | 3 DOUGLAS | Partially Verified - | - |
| 20-16-205-005-0000 | 5537 S LA SALLE ST | Owned by City - | RS-3 | 3 ENGLEWOOD | Partially Verified - | _ |
| 20-03-424-024-0000 | 542 E 47TH ST | Owned by City - | B1-3 | 3 GRAND BOULEVARD | Unverified - | _ |
| 20-16-205-006-0000 | 5541 S LA SALLE ST | | RS-3 | 3 ENGLEWOOD | Unverified - | |
| | | Owned by City - | | | | - |
| 20-09-416-043-0000 | 5316 S PRINCETON AVE | Owned by City - | RS-3 | 3 FULLER PARK | Unverified - | - |
| 20-10-105-005-0000 | 4704 S DR MARTIN LUTHER KING JR DR | Owned by City - | B1-5 | 3 GRAND BOULEVARD | Partially Verified - | - |
| 20-16-206-072-0000 | 5616 S LAFAYETTE AVE | Owned by City - | RS-3 | 3 WASHINGTON PARK | Partially Verified - | - |
| 20-10-105-004-0000 | 4702 S DR MARTIN LUTHER KING JR DR | Owned by City - | B1-5 | 3 GRAND BOULEVARD | Partially Verified - | - |
| 20-09-401-011-0000 | 316 W 52ND ST | Owned by City - | RS-3 | 3 FULLER PARK | Unverified - | - |
| 20-09-409-019-0000 | 5246 S PRINCETON AVE | Owned by City - | RS-3 | 3 FULLER PARK | Partially Verified - | - |
| 20-09-310-017-0000 | 5241 S UNION AVE | Owned by City - | RS-3 | 3 NEW CITY | Unverified - | - |
| 20-09-319-040-0000 | 5314 S WALLACE ST | Owned by City - | RS-3 | 3 NEW CITY | Unverified - | - |
| 20-16-206-043-0000 | 5647 S PERRY AVE | Owned by City - | RS-3 | 3 WASHINGTON PARK | Partially Verified - | |
| | | | | | , | - |
| 20-09-211-050-0000 | 4954 S PRINCETON AVE | Owned by City - | RS-3 | 3 FULLER PARK | Unverified - | - |
| 20-10-201-010-0000 | 4710 S FORRESTVILLE AVE | Owned by City - | RM-5 | 3 GRAND BOULEVARD | Partially Verified - | - |
| 20-03-122-037-0000 | 4230 S CALUMET AVE | Owned by City - | RM-5 | 3 GRAND BOULEVARD | Partially Verified - | - |
| 20-03-111-020-0000 | 4022 S DR MARTIN LUTHER KING JR DR | Owned by City - | RM-5 | 3 GRAND BOULEVARD | Partially Verified - | - |
| 20-16-206-006-0000 | 35 W GARFIELD BLVD | Owned by City - | RT-4 | 3 WASHINGTON PARK | Partially Verified - | - |
| 17-34-313-007-0000 | 12 E 37TH PL | Owned by City - | C1-3 | 3 DOUGLAS | Unverified - | - |
| 20-10-109-014-0000 | 219 E 48TH ST | Owned by City - | RM-5 | 3 GRAND BOULEVARD | Partially Verified - | _ |
| 20-10-103-014-0000 | 5136 S PRINCETON AVE | Owned by City - | RS-3 | 3 FULLER PARK | Unverified - | - |
| | | | | | | - |
| 20-09-310-024-0000 | 5200 S LOWE AVE | Owned by City - | RS-3 | 3 NEW CITY | Unverified - | - |
| 20-03-418-001-0000 | 601 E 45TH ST | Owned by City - | RT-4 | 3 GRAND BOULEVARD | Partially Verified - | - |
| 20-09-202-030-0000 | 4761 S PRINCETON AVE | Owned by City - | RS-3 | 3 FULLER PARK | Unverified - | - |
| 17-27-108-013-0000 | 2319 S STATE ST | Owned by City - | DX-3 | 3 NEAR SOUTH SIDE | Partially Verified - | - |
| 20-03-422-029-0000 | 4652 S VINCENNES AVE | Owned by City - | C2-1 | 3 GRAND BOULEVARD | Partially Verified - | - |
| 20-10-302-020-0000 | 5122 S INDIANA AVE | Owned by City - | RM-5 | 3 WASHINGTON PARK | Partially Verified - | - |
| 20-09-416-009-0000 | 5327 S SHIELDS AVE | Owned by City - | RS-3 | 3 FULLER PARK | Partially Verified - | _ |
| | 344 W GARFIELD BLVD | Owned by City - | B3-2 | 3 FULLER PARK | Unverified - | - |
| 20-09-415-003-0000 | | | | | | - |
| 20-09-408-024-0000 | 5222 S PRINCETON AVE | Owned by City - | RS-3 | 3 FULLER PARK | Partially Verified - | - |
| 20-04-409-020-0000 | 4423 S WELLS ST | Owned by City - | RS-3 | 3 FULLER PARK | Partially Verified - | - |
| 20-04-414-026-0000 | 4466 S SHIELDS AVE | Owned by City - | RS-3 | 3 FULLER PARK | Unverified - | - |
| 20-10-104-009-0000 | 4743 S PRAIRIE AVE | Owned by City - | RM-5 | 3 GRAND BOULEVARD | Partially Verified - | - |
| 20-09-417-069-0000 | 4743 3 PRAIRIE AVE | | | | and the same of th | |
| | 5430 S WELLS ST | Owned by City - | RS-3 | 3 FULLER PARK | Unverified - | - |
| 20-09-416-002-0000 | | Owned by City - Owned by City - | RS-3 RS-3 | 3 FULLER PARK 3 FULLER PARK | Unverified - Partially Verified - | - |
| | 5430 S WELLS ST | Owned by City - | | | | - - |
| 20-09-416-002-0000 20-10-122-009-0000 | 5430 S WELLS ST 5306 S SHIELDS AVE 5000 S CALUMET AVE | Owned by City - Owned by City - | RS-3 RM-5 | 3 FULLER PARK 3 GRAND BOULEVARD | Partially Verified - Partially Verified - | - - - |
| 20-09-416-002-0000 20-10-122-009-0000 20-03-323-019-0000 | 5430 S WELLS ST 5306 S SHIELDS AVE 5000 S CALUMET AVE 4640 S DR MARTIN LUTHER KING JR DR | Owned by City - Owned by City - Owned by City - | RS-3 RM-5 B3-3 | 3 FULLER PARK 3 GRAND BOULEVARD 3 GRAND BOULEVARD | Partially Verified - Partially Verified - Partially Verified - | - - - |
| 20-09-416-002-0000 20-10-122-009-0000 | 5430 S WELLS ST 5306 S SHIELDS AVE 5000 S CALUMET AVE | Owned by City - Owned by City - | RS-3 RM-5 | 3 FULLER PARK 3 GRAND BOULEVARD | Partially Verified - Partially Verified - | - - - - |

| 20-10-100-032-0000 | | | | | | |
|----------------------------------------------------------------------------------------------------------------------------------------------------------------------------------------------------------------------------------------------------------------------------------------------------------------------------------------------------------------------------------------------------------------------------------------------------------------------------------------------------------------------------------------------------------------------------------------------------------------------------------------------------------------------------------------------------------------------------------------------------------------------------------------------------------------------------------------------------------------------------------------------------|--------------------------------------------------------------------------------------------------------------------------------------------------------------------------------------------------------------------------------------------------------------------------------------------------------------------------------------------------------------------------------------------------------------------------------------------------------------------------------------------------------------------------------------------------------------------------------------------------------------------------------------------------------------------------------------------------------------------------------------------------------------------------------------------------------------------|-------------------------------------------------------------------------------------------------------------------------------------------------------------------------------------------------------------------------------------------------------------------------------------------------------------------------------------------------------------------------------------------------------------------------------------------------------------------------------------------------------------------------------------------------------------------------------------------------------------------------------------------------------------------------------------------------------------------------------------------------------------------------------------------------------------------------------------------------------------------------------------------------------------------------------------------------------------|------------------------------------------------------------------------------------------------------------------------------------------------------------------------------------------------------|---------------------------------------------------------------------------------------------------------------------------------------------------------------------------------------------------------------------------------------------------------------------------------------------------------------------------------------------------------------------------------------------------------------------------------------------------------------------------------------------------------------------------------------------------------------------------------------------------------------------------------------------------------------------------------------------------------------------------------------------------------------------------------------------------------------------------------------------------------------------------------------------------------------------------------------------------------------------------------------------------------------------------------------------------------------------------------------------------------------------------------------------------------------------------------------------------------------------------------------------------------------------------------------------------------------------------------------------------------------------------------------------------------------------------------------------------------------------------------------------------------------------------------------------------------------------------------------------------------------------------------------------------------------------------------------------------------------------------------------------------------------------------------------------------------------------------------------------------------------------------------------------------------------------------------------------------------------------------------------------------------------------------------------------------------------------------------------------------------|----------------------------------------------------------------------------------------------------------------------------------------------------------------------------------------------------------------------------------------------------------------------------------------------------------------------------------------------------------------------------------------------------------------------------------------------------------------------------------------------------------------------------------------------------------------------------------------------------------------------------------------------------------------------------------------------------------------------------------------------------------------------------------------------------------------------------------------------------------------------------------------------------------------------------------------------------------------------------------------------------------------------------------------------------------------------------------------------------------------------------------------------------------------------------------------------------------------------------------------------------------------------------------------------------------------------------------------------------------------------------------------|-------------------------------------------|
| | 4738 S WABASH AVE | Owned by City - | RT-4 | 3 GRAND BOULEVARD | Partially Verified - | - |
| 17-34-306-045-0000 | 3671 S STATE ST | Owned by City - | C2-3 | 3 DOUGLAS | Unverified - | - |
| 20-16-206-026-0000 | 5605 S PERRY AVE | Owned by City - | RS-3 | 3 WASHINGTON PARK | Partially Verified - | - |
| 20-09-310-042-0000 | 5244 S LOWE AVE | Owned by City - | RS-3 | 3 NEW CITY | Unverified - | - |
| 20-03-108-030-0000 | 4005 S MICHIGAN AVE | Owned by City - | M1-3 | 3 GRAND BOULEVARD | Partially Verified - | - |
| 20-10-113-013-0000 | 4935 S WABASH AVE | Owned by City - | RT-4 | 3 GRAND BOULEVARD | Partially Verified - | - |
| 20-03-315-034-0000 | 4546 S PRAIRIE AVE | Owned by City - | RM-5 | 3 GRAND BOULEVARD | Partially Verified - Unverified - | - |
| 20-09-401-002-0000 20-03-400-024-0000 | 325 W 51ST PL 4320 S VERNON AVE | Owned by City - Owned by City - | RS-3 RM-5 | 3 FULLER PARK 3 GRAND BOULEVARD | Partially Verified - | |
| 20-16-206-004-0000 | 41 W GARFIELD BLVD | Owned by City - | RT-4 | 3 WASHINGTON PARK | Partially Verified - | |
| 20-10-312-003-0000 | 5313 S PRAIRIE AVE | Owned by City - | RM-5 | 3 WASHINGTON PARK | Partially Verified - | |
| 20-10-302-036-0000 | 5168 S INDIANA AVE | Owned by City - | RM-5 | 3 WASHINGTON PARK | Partially Verified - | - |
| 20-10-309-009-0000 | 5323 S WABASH AVE | Owned by City - | RT-4 | 3 WASHINGTON PARK | Partially Verified - | - |
| 20-10-305-020-0000 | 5118 S CALUMET AVE | Owned by City - | RM-5 | 3 WASHINGTON PARK | Partially Verified - | - |
| 17-34-323-016-0000 | 3809 S MICHIGAN AVE | Owned by City - | C1-3 | 3 DOUGLAS | Partially Verified - | - |
| 20-09-303-018-0000 | 5135 S LOWE AVE | Owned by City - | RS-3 | 3 NEW CITY | Partially Verified - | - |
| 20-09-211-051-0000 20-09-416-084-0000 | 4956 S PRINCETON AVE 315 W 53RD ST | Owned by City - Owned by City - | RS-3 RS-3 | 3 FULLER PARK 3 FULLER PARK | Unverified - Partially Verified - | - |
| 20-10-209-004-0000 | 4823 S VINCENNES AVE | Owned by City - | RM-5 | 3 GRAND BOULEVARD | Partially Verified - | _ |
| 17-34-308-012-0000 | 3665 S MICHIGAN AVE | Owned by City - | C1-3 | 3 DOUGLAS | Partially Verified - | - |
| 20-04-416-007-0000 | 4445 S PRINCETON AVE | Owned by City - | RS-3 | 3 FULLER PARK | Partially Verified - | - |
| 20-03-304-026-0000 | 4312 S CALUMET AVE | Owned by City - | RM-5 | 3 GRAND BOULEVARD | Partially Verified - | - |
| 17-34-322-017-0000 | 3827 S WABASH AVE | Owned by City - | RM-5 | 3 DOUGLAS | Unverified - | - |
| 20-04-403-020-0000 | 4322 S WENTWORTH AVE | Owned by City - | B3-1 | 3 FULLER PARK | Partially Verified - | - |
| 20-09-416-072-0000 20-03-418-019-0000 | 5442 S PRINCETON AVE 4525 S ST LAWRENCE AVE | Owned by City - | B3-2 RT-4 | 3 FULLER PARK 3 GRAND BOULEVARD | Unverified - Partially Verified - | - |
| 20-09-416-064-0000 | 5416 S PRINCETON AVE | Owned by City - Owned by City - | RS-3 | 3 FULLER PARK | Unverified - | |
| 20-03-120-020-0000 | 4226 S INDIANA AVE | Owned by City - | RM-5 | 3 GRAND BOULEVARD | Partially Verified - | - |
| 20-10-123-008-0000 | 5021 S CALUMET AVE | Owned by City - | RM-5 | 3 GRAND BOULEVARD | Partially Verified - | - |
| 20-09-218-019-0000 | 5045 S SHIELDS AVE | Owned by City - | RS-3 | 3 FULLER PARK | Unverified - | - |
| 20-10-305-042-0000 | 5232 S CALUMET AVE | Owned by City - | RM-5 | 3 WASHINGTON PARK | Partially Verified - | - |
| 17-34-320-021-0000 | 3749 S STATE ST | Owned by City - | C1-3 | 3 DOUGLAS | Unverified - | - |
| 20-10-123-006-0000 | 5017 S CALUMET AVE | Owned by City - | RM-5 | 3 GRAND BOULEVARD | Partially Verified - | - |
| 20-09-401-006-0000 | 315 W 51ST PL | Owned by City - | RS-3 | 3 FULLER PARK | Unverified - | - |
| 20-03-109-040-0000 20-09-211-002-0000 | 4050 S PRAIRIE AVE 323 W 48TH PL | Owned by City - Owned by City - | RM-5 RS-3 | 3 GRAND BOULEVARD 3 FULLER PARK | Partially Verified - Partially Verified - | - |
| 20-03-418-046-0000 | 624 E 46TH ST | Owned by City - | RT-4 | 3 GRAND BOULEVARD | Partially Verified - | - |
| 20-09-416-031-0000 | 5433 S SHIELDS AVE | Owned by City - | RS-3 | 3 FULLER PARK | Unverified - | - |
| 20-16-200-041-0000 | 5560 S SHIELDS AVE | Owned by City - | RS-3 | 3 ENGLEWOOD | Partially Verified - | - |
| 20-09-218-024-0000 | 5010 S PRINCETON AVE | Owned by City - | RS-3 | 3 FULLER PARK | Unverified - | - |
| 17-34-308-029-0000 | 3666 S INDIANA AVE | Owned by City - | C1-3 | 3 DOUGLAS | Partially Verified - | - |
| 20-09-417-016-0000 | 5343 S PRINCETON AVE | Owned by City - | RS-3 | 3 FULLER PARK | Partially Verified - | - |
| 20-16-202-055-0000 | 5540 S WELLS ST | Owned by City - | RS-3 | 3 ENGLEWOOD | Unverified - | - |
| 20-03-400-046-0000 20-09-416-085-0000 | 4311 S VERNON AVE 313 W 53RD ST | Owned by City - Owned by City - | B3-3 RS-3 | 3 GRAND BOULEVARD 3 FULLER PARK | Partially Verified - Partially Verified - | - |
| 20-03-418-016-0000 | 4517 S ST LAWRENCE AVE | Owned by City - | RT-4 | 3 GRAND BOULEVARD | Partially Verified - | - |
| 20-09-409-007-0000 | 324 W 53RD ST | Owned by City - | RS-3 | 3 FULLER PARK | Unverified - | - |
| 20-10-312-015-0000 | 5351 S PRAIRIE AVE | Owned by City - | RM-5 | 3 WASHINGTON PARK | Partially Verified - | - |
| 20-10-301-065-0000 | 5121 S WABASH AVE | Owned by City - | RT-4 | 3 WASHINGTON PARK | Partially Verified - | - |
| 20-16-200-048-0000 | 5546 S SHIELDS AVE | Owned by City - | RS-3 | 3 ENGLEWOOD | Unverified - | - |
| 20-03-421-014-0000 | 420 E 46TH PL | Owned by City - | RM-5 | 3 GRAND BOULEVARD | Unverified - | - |
| 20-10-311-013-0000 20-16-204-002-0000 | 5347 S INDIANA AVE 5525 S WENTWORTH AVE | Owned by City - Owned by City - | RM-5 RT-4 | 3 WASHINGTON PARK 3 ENGLEWOOD | Partially Verified - Unverified - | - |
| 20-03-106-031-0000 | 4030 S WABASH AVE | Owned by City - | RM-5 | 3 GRAND BOULEVARD | Partially Verified - | - |
| 20-09-318-019-0000 | 5345 S UNION AVE | Owned by City - | RS-3 | 3 NEW CITY | Unverified - | |
| 20-09-212-030-0000 | 4949 S PRINCETON AVE | Owned by City - | RS-3 | 3 FULLER PARK | Unverified - | - |
| 20-03-108-005-0000 | 4019 S MICHIGAN AVE | Owned by City - | RM-5 | 3 GRAND BOULEVARD | Unverified - | - |
| 20-04-406-049-0000 | 4420 S SHIELDS AVE | Owned by City - | RS-3 | 3 FULLER PARK | Partially Verified - | - |
| 20-09-417-059-0000 | 5364 S WELLS ST | Owned by City - | RS-3 | 3 FULLER PARK | Unverified - | - |
| 20-09-310-038-0000 17-34-322-021-0000 | 5234 S LOWE AVE 3835 S WABASH AVE | Owned by City - Owned by City - | RS-3 | 3 NEW CITY | Unverified - Unverified - | - |
| 20-10-310-040-0000 | 5334 S INDIANA AVE | Owned by City - Owned by City - | RM-5 RM-5 | 3 DOUGLAS 3 WASHINGTON PARK | Partially Verified - | |
| 20-04-222-016-0000 | 4211 S PRINCETON AVE | Owned by City - | RS-3 | 3 FULLER PARK | Partially Verified - | _ |
| 20-03-311-020-0000 | 4451 S CALUMET AVE | Owned by City - | RM-5 | 3 GRAND BOULEVARD | Partially Verified - | - |
| 20-03-120-016-0000 | 4212 S INDIANA AVE | Owned by City - | RM-5 | 3 GRAND BOULEVARD | Partially Verified - | |
| 20-10-110-028-0000 | 4850 S CALUMET AVE | Owned by City - | RM-5 | | | - |
| 20-10-312-002-0000 | | | | 3 GRAND BOULEVARD | Partially Verified - | - |
| | 5309 S PRAIRIE AVE | Owned by City - | RM-5 | 3 WASHINGTON PARK | Partially Verified - | - |
| 20-09-201-060-0000 | 5309 S PRAIRIE AVE 4760 S PRINCETON AVE | Owned by City - Owned by City - | RM-5 RS-3 | 3 WASHINGTON PARK 3 FULLER PARK | Partially Verified - Partially Verified - | - |
| 20-09-201-060-0000 20-03-311-010-0000 | 5309 S PRAIRIE AVE 4760 S PRINCETON AVE 4413 S CALUMET AVE | Owned by City - Owned by City - Owned by City - | RM-5 RS-3 RM-5 | 3 WASHINGTON PARK 3 FULLER PARK 3 GRAND BOULEVARD | Partially Verified - Partially Verified - Partially Verified - | - |
| 20-09-201-060-0000 20-03-311-010-0000 20-03-310-028-0000 | 5309 S PRAIRIE AVE 4760 S PRINCETON AVE 4413 S CALUMET AVE 4450 S CALUMET AVE | Owned by City - Owned by City - Owned by City - Owned by City - | RM-5 RS-3 RM-5 RM-5 | 3 WASHINGTON PARK 3 FULLER PARK 3 GRAND BOULEVARD 3 GRAND BOULEVARD | Partially Verified - Partially Verified - Partially Verified - Partially Verified - | - - - - - |
| 20-09-201-060-0000 20-03-311-010-0000 | 5309 S PRAIRIE AVE 4760 S PRINCETON AVE 4413 S CALUMET AVE | Owned by City - Owned by City - Owned by City - | RM-5 RS-3 RM-5 | 3 WASHINGTON PARK 3 FULLER PARK 3 GRAND BOULEVARD | Partially Verified - Partially Verified - Partially Verified - | - - - - - |
| 20-09-201-060-0000 20-03-311-010-0000 20-03-310-028-0000 20-04-443-034-0000 17-34-326-019-0000 20-10-123-023-0000 | 5309 S PRAIRIE AVE 4760 S PRINCETON AVE 4413 S CALUMET AVE 4450 S CALUMET AVE 123 W 46TH PL 3841 S GILES AVE 5029 S CALUMET AVE | Owned by City - | RM-5 RS-3 RM-5 RM-5 M1-2 RM-5 RM-5 | 3 WASHINGTON PARK 3 FULLER PARK 3 GRAND BOULEVARD 3 GRAND BOULEVARD 3 FULLER PARK 3 DOUGLAS 3 GRAND BOULEVARD | Partially Verified - | - - - - - - - |
| 20-09-201-060-0000 20-03-311-010-0000 20-03-310-028-0000 20-04-443-034-0000 17-34-326-019-0000 20-10-123-023-0000 20-09-200-021-0000 | 5309 S PRAIRIE AVE 4760 S PRINCETON AVE 4413 S CALUMET AVE 4450 S CALUMET AVE 123 W 46TH PL 3841 S GILES AVE 5029 S CALUMET AVE 4728 S SHIELDS AVE | Owned by City - | RM-5 RS-3 RM-5 RM-5 M1-2 RM-5 RM-5 RS-3 | 3 WASHINGTON PARK 3 FULLER PARK 3 GRAND BOULEVARD 3 GRAND BOULEVARD 3 FULLER PARK 3 DOUGLAS 3 GRAND BOULEVARD 3 FULLER PARK | Partially Verified - Unverified - | - - - - - - - |
| 20-09-201-060-0000 20-03-311-010-0000 20-03-310-028-0000 20-04-443-034-0000 17-34-326-019-0000 20-10-123-023-0000 20-09-200-021-0000 17-34-321-003-0000 | 5309 S PRAIRIE AVE 4760 S PRINCETON AVE 4413 S CALUMET AVE 4450 S CALUMET AVE 123 W 46TH PL 3841 S GILES AVE 5029 S CALUMET AVE 4728 S SHIELDS AVE 3807 S STATE ST | Owned by City - | RM-5 RS-3 RM-5 RM-5 M1-2 RM-5 RM-5 RS-3 C1-3 | 3 WASHINGTON PARK 3 FULLER PARK 3 GRAND BOULEVARD 3 GRAND BOULEVARD 3 FULLER PARK 3 DOUGLAS 3 GRAND BOULEVARD 3 FULLER PARK 3 DOUGLAS 4 FULLER PARK 3 DOUGLAS | Partially Verified - Unverified - Partially Verified - Partially Verified - | - - - - - - - - - |
| 20-09-201-060-0000 20-03-311-010-0000 20-03-310-028-0000 20-04-443-034-0000 17-34-326-019-0000 20-10-123-023-0000 20-09-200-021-0000 17-34-321-003-0000 20-03-418-047-0000 | 5309 S PRAIRIE AVE 4760 S PRINCETON AVE 4413 S CALUMET AVE 4450 S CALUMET AVE 123 W 46TH PL 3841 S GIES AVE 5029 S CALUMET AVE 4728 S SHIELDS AVE 3807 S STATE ST 626 E 46TH ST | Owned by City | RM-5 RS-3 RM-5 RM-5 M1-2 RM-5 RM-5 RS-3 C1-3 RT-4 | 3 WASHINGTON PARK 3 FULLER PARK 3 GRAND BOULEVARD 3 GRAND BOULEVARD 3 FULLER PARK 3 DOUGLS 3 GRAND BOULEVARD 3 FULLER PARK 3 FULLER PARK 3 DOUGLS 3 GRAND BOULEVARD 3 DOUGLS 3 GRAND BOULEVARD | Partially Verified - Unverified - Partially Verified - Partially Verified - Partially Verified - Partially Verified - | - |
| 20-09-201-060-0000 20-03-311-010-0000 20-03-310-028-0000 20-04-443-034-0000 17-34-326-019-0000 20-10-123-023-0000 20-09-200-021-0000 17-34-321-003-0000 20-03-418-047-0000 20-16-204-059-0000 | 5309 S PRAIRIE AVE 4760 S PRINCETON AVE 4413 S CALUMET AVE 4450 S CALUMET AVE 123 W 46TH PL 3841 S GILES AVE 5029 S CALUMET AVE 4728 S SHIELDS AVE 3807 S STATE ST 626 E 46TH ST 5644 S LA SALLE ST | Owned by City | RM-5 RS-3 RM-5 RM-5 M1-2 RM-5 RM-5 RS-3 C1-3 RT-4 | 3 WASHINGTON PARK 3 FULLER PARK 3 GRAND BOULEVARD 3 GRAND BOULEVARD 3 FULLER PARK 3 DOUGLAS 3 GRAND BOULEVARD 3 FULLER PARK 3 DOUGLAS 3 GRAND BOULEVARD 3 GRAND BOULEVARD 3 GRAND BOULEVARD 3 GRAND BOULEVARD 3 ENGLEWOOD | Partially Verified - Unverified - Partially Verified - Partially Verified - Partially Verified - Unverified - Unverified - | - |
| 20-09-201-060-0000 20-03-311-010-0000 20-03-310-028-0000 20-04-443-034-0000 17-34-326-019-0000 20-10-123-023-0000 20-09-200-021-0000 17-34-321-003-0000 20-03-418-047-0000 20-03-418-047-0000 20-03-414-022-0000 | 5309 S PRAIRIE AVE 4760 S PRINCETON AVE 4413 S CALUMET AVE 4450 S CALUMET AVE 123 W 46TH PL 3841 S GILES AVE 5029 S CALUMET AVE 4728 S SHIELDS AVE 3807 S STATE ST 626 E 46TH ST 5644 S LA SALLE ST 5344 S SHIELDS AVE | Owned by City - | RM-5 RS-3 RM-5 RM-5 M1-2 RM-5 RM-5 RS-3 C1-3 RT-4 B3-1 RS-3 | 3 WASHINGTON PARK 3 FULLER PARK 3 GRAND BOULEVARD 3 GRAND BOULEVARD 3 FULLER PARK 3 DOUGLAS 3 GRAND BOULEVARD 3 FULLER PARK 3 DOUGLAS 3 GRAND BOULEVARD 3 GRAND BOULEVARD 3 FULLER PARK 7 FULLER PARK 8 FULLER PARK | Partially Verified - Unverified - Partially Verified - | - |
| 20-09-201-060-0000 20-03-311-010-0000 20-03-310-028-0000 20-04-443-034-0000 17-34-326-019-0000 20-10-123-023-0000 20-09-200-021-0000 17-34-321-003-0000 20-03-418-047-0000 20-16-204-059-0000 | 5309 S PRAIRIE AVE 4760 S PRINCETON AVE 4413 S CALUMET AVE 4413 S CALUMET AVE 123 W 46TH PL 3841 S GIES AVE 5029 S CALUMET AVE 4728 S SHIELDS AVE 3807 S STATE ST 626 E 46TH ST 5644 S LA SALLE ST 5344 S SHIELDS AVE | Owned by City | RM-5 RS-3 RM-5 RM-5 M1-2 RM-5 RM-5 RS-3 C1-3 RT-4 | 3 WASHINGTON PARK 3 FULLER PARK 3 GRAND BOULEVARD 3 GRAND BOULEVARD 3 FULLER PARK 3 DOUGLAS 3 GRAND BOULEVARD 3 FULLER PARK 3 DOUGLAS 3 GRAND BOULEVARD 3 GRAND BOULEVARD 3 GRAND BOULEVARD 3 GRAND BOULEVARD 3 ENGLEWOOD | Partially Verified - Unverified - Partially Verified - Partially Verified - Unverified - Unverified - Unverified - Unverified - Unverified - Unverified - | - |
| 20-09-201-060-0000 20-03-311-010-0000 20-03-310-028-0000 20-04-443-034-0000 17-34-326-019-0000 20-09-200-021-0000 17-34-321-003-0000 20-09-200-021-0000 20-03-418-047-0000 20-16-204-059-0000 20-09-414-022-0000 20-09-416-061-0000 | 5309 S PRAIRIE AVE 4760 S PRINCETON AVE 4413 S CALUMET AVE 4450 S CALUMET AVE 123 W 46TH PL 3841 S GILES AVE 5029 S CALUMET AVE 4728 S SHIELDS AVE 3807 S STATE ST 626 E 46TH ST 5644 S LA SALLE ST 5344 S SHIELDS AVE | Owned by City - | RM-5 RS-3 RM-5 RM-5 M1-2 RM-5 RM-5 RS-3 C1-3 RT-4 B3-1 RS-3 RS-3 | 3 WASHINGTON PARK 3 FULLER PARK 3 GRAND BOULEVARD 3 GRAND BOULEVARD 3 FULLER PARK 3 DOUGLS 3 GRAND BOULEVARD 3 FULLER PARK 3 DOUGLS 3 GRAND BOULEVARD 3 ENGLEWOOD 3 FULLER PARK 3 FULLER PARK 3 FULLER PARK | Partially Verified - Unverified - Partially Verified - | - |
| 20-09-201-060-0000 20-03-311-010-0000 20-03-310-028-0000 20-04-443-034-0000 17-34-326-019-0000 20-19-20-021-0000 17-34-321-003-0000 20-09-200-021-0000 17-34-321-003-0000 20-09-416-07-0000 20-09-416-07-0000 20-09-416-061-0000 20-09-416-061-0000 | 5309 S PRAIRIE AVE 4760 S PRINCETON AVE 4413 S CALUMET AVE 4413 S CALUMET AVE 123 W 46TH PL 3841 S GILES AVE 5029 S CALUMET AVE 4728 S SHIELDS AVE 3807 S STATE ST 5644 S LA SALLE ST 5344 S SHIELDS AVE 5408 S PRINCETON AVE 5409 S SHIELDS AVE | Owned by City | RM-5 RS-3 RM-5 RM-5 M1-2 RM-5 RM-5 RS-3 C1-3 RT-4 B3-1 RS-3 RS-3 | 3 WASHINGTON PARK 3 FULLER PARK 3 GRAND BOULEVARD 3 GRAND BOULEVARD 3 FULLER PARK 3 DOUGLAS 3 GRAND BOULEVARD 3 FULLER PARK 3 DOUGLAS 3 GRAND BOULEVARD 3 GRAND BOULEVARD 3 ENGLEWOOD 3 FULLER PARK 3 FULLER PARK 3 FULLER PARK | Partially Verified - | - |
| 20-09-201-060-0000 20-03-311-010-0000 20-03-310-028-0000 20-04-443-034-0000 17-34-326-019-0000 20-10-123-023-0000 20-09-200-021-0000 17-34-321-003-0000 20-09-416-407-0000 20-16-204-059-0000 20-09-416-061-0000 20-09-416-061-0000 20-09-416-080-0000 20-15-104-010-0000 20-09-318-021-0000 | 5309 S PRAIRIE AVE 4760 S PRINCETON AVE 4413 S CALUMET AVE 4413 S CALUMET AVE 4450 S CALUMET AVE 123 W 46TH PL 3841 S GILES AVE 5029 S CALUMET AVE 4728 S SHIELDS AVE 3807 S STATE ST 5644 S LA SALLE ST 5344 S SHIELDS AVE 5409 S PRINCETON AVE 5409 S SHIELDS AVE 343 E GARFIELD BLVD 5001 S PRINCETON AVE 5349 S UNION AVE | Owned by City | RM-5 RS-3 RM-5 RM-5 RM-5 RM-5 RM-5 RS-3 C1-3 RT-4 B3-1 RS-3 RS-3 RS-3 RS-3 | 3 WASHINGTON PARK 3 FULLER PARK 3 GRAND BOULEVARD 3 GRAND BOULEVARD 3 FULLER PARK 3 DOUGLAS 3 GRAND BOULEVARD 3 FULLER PARK 3 DOUGLAS 3 GRAND BOULEVARD 3 ENGLEWOOD 3 FULLER PARK | Partially Verified - Unverified - Unverified - Unverified - | - |
| 20-09-201-060-0000 20-03-311-010-0000 20-03-310-028-0000 20-04-443-034-0000 17-34-326-019-0000 20-10-123-023-0000 20-09-200-021-0000 17-34-321-003-0000 20-03-418-047-0000 20-09-414-022-0000 20-09-416-080-0000 20-09-416-080-0000 20-09-219-001-00000 20-09-219-001-00000 20-09-219-001-00000 20-09-318-021-00000 20-09-318-021-00000 20-10-103-010-00000 | 5309 S PRAIRIE AVE 4760 S PRINCETON AVE 4413 S CALUMET AVE 4450 S CALUMET AVE 123 W 46TH PL 3841 S GIES AVE 5029 S CALUMET AVE 4728 S SHIELDS AVE 3807 S STATE ST 626 E 46TH ST 5644 S LA SALLE ST 5344 S SHIELDS AVE 5408 S PRINCETON AVE 5409 S SHIELDS AVE 343 E GARFIELD BLVD 5001 S PRINCETON AVE 5494 S UNION AVE 4741 S INDIANA AVE | Owned by City | RM-5 RS-3 RM-5 RM-5 RM-5 RM-5 RM-5 RS-3 RT-4 B3-1 RS-3 RS-3 RS-3 RS-3 RS-3 RS-3 RS-3 RS-3 | 3 WASHINGTON PARK 3 FULLER PARK 3 GRAND BOULEVARD 3 GRAND BOULEVARD 3 FULLER PARK 3 DOUGLAS 3 GRAND BOULEVARD 3 FULLER PARK 3 DOUGLAS 3 GRAND BOULEVARD 3 FULLER PARK 3 DOUGLAS 4 ENGLEWOOD 5 FULLER PARK 5 FULLER PARK 5 FULLER PARK 6 WASHINGTON PARK 7 FULLER PARK 7 FULLER PARK 8 FULLER PARK 9 FULLER PARK 1 FULLER PARK 1 FULLER PARK 1 FULLER PARK 2 FULLER PARK 3 WASHINGTON PARK 3 NEW CITY 3 GRAND BOULEVARD | Partially Verified - Unverified - Partially Verified - Unverified - Partially Verified - Unverified - Unverified - Unverified - Unverified - Unverified - Unverified - | - - - - - |
| 20-09-201-060-0000 20-03-311-0110-0000 20-03-311-0110-0000 20-04-443-034-0000 17-34-326-019-0000 20-09-200-021-0000 17-34-321-003-0000 20-09-200-021-0000 20-03-418-047-0000 20-16-204-059-0000 20-09-416-061-0000 20-09-416-080-0000 20-09-318-021-0000 20-09-318-021-0000 20-09-318-021-0000 20-09-318-021-0000 20-09-318-021-0000 20-09-222-060-0000 | 5309 S PRAIRIE AVE 4760 S PRINCETON AVE 4413 S CALUMET AVE 4413 S CALUMET AVE 4450 S CALUMET AVE 123 W 46TH PL 3841 S GIES AVE 5029 S CALUMET AVE 4728 S SHIELDS AVE 3807 S STATE ST 626 E 46TH ST 5644 S LA SALLE ST 5448 S PRINCETON AVE 5409 S SHIELDS AVE 4348 G SARFIELD BLVD 5001 S PRINCETON AVE 5349 S UNION AVE 4741 S INDIANA AVE 4721 S INDIANA AVE | Owned by City | RM-5 RS-3 RM-5 RM-5 RM-5 RM-5 RM-5 RS-3 C1-3 RT-4 B3-1 RS-3 RS-3 RS-3 RS-3 RS-3 RS-3 RS-3 RS-3 | 3 WASHINGTON PARK 3 FULLER PARK 3 GRAND BOULEVARD 3 GRAND BOULEVARD 3 FULLER PARK 3 DOUGLAS 3 GRAND BOULEVARD 3 FULLER PARK 3 DOUGLAS 3 GRAND BOULEVARD 3 GRAND BOULEVARD 3 ENGLEWOOD 4 FULLER PARK 3 FULLER PARK 3 FULLER PARK 3 WASHINGTON PARK 5 FULLER PARK 3 IN WASHINGTON PARK 5 FULLER PARK 5 FULLER PARK 7 FULLER PARK | Partially Verified - Unverified - | - |
| 20-09-201-060-0000 20-03-311-010-0000 20-03-310-028-0000 20-04-443-034-0000 17-34-326-019-0000 20-10-123-023-0000 20-09-200-021-0000 17-34-321-003-0000 20-09-210-0000 20-09-416-040-0000 20-09-416-061-0000 20-09-416-080-0000 20-15-104-010-0000 20-09-318-021-0000 20-09-318-021-0000 20-10-103-010-0000 20-09-212-006-00000 20-09-212-006-00000 20-09-212-006-00000 | 5309 S PRAIRIE AVE 4760 S PRINCETON AVE 4413 S CALUMET AVE 4413 S CALUMET AVE 4413 S CALUMET AVE 123 W 46TH PL 3841 S GILES AVE 5029 S CALUMET AVE 4728 S SHELLDS AVE 3807 S STATE ST 626 E 46TH ST 5344 S LA SALLE ST 5344 S S PRINCETON AVE 5408 S PRINCETON AVE 5408 S PRINCETON AVE 5418 E GARFIELD BLVD 5001 S PRINCETON AVE 5424 S WELLS ST 3419 L SINION AVE 4741 S INDIANA AVE 4224 S WELLS ST 317 W 48TH PL | Owned by City | RM-5 RS-3 RM-5 RM-5 RM-5 RM-5 RM-5 RS-3 RT-4 B3-1 RS-3 RS-3 RS-3 RS-3 RS-3 RS-3 RS-3 RS-3 | 3 WASHINGTON PARK 3 FULLER PARK 3 GRAND BOULEVARD 3 GRAND BOULEVARD 3 GRAND BOULEVARD 3 FULLER PARK 3 DOUGLAS 3 GRAND BOULEVARD 3 FULLER PARK 3 DOUGLAS 3 GRAND BOULEVARD 3 GRAND BOULEVARD 3 FULLER PARK 4 FULLER PARK 5 FULLER PARK 5 FULLER PARK 7 FULLER PARK 8 FULLER PARK 9 FULLER PARK 1 FULLER PARK 1 FULLER PARK 1 FULLER PARK 1 FULLER PARK 2 FULLER PARK 3 FULLER PARK 3 FULLER PARK 4 FULLER PARK 5 FULLER PARK 5 FULLER PARK 6 FULLER PARK | Partially Verified - Unverified - Unverified - Unverified - Unverified - Unverified - Partially Verified - | - - - - - |
| 20-09-201-060-0000 20-03-311-0110-0000 20-03-311-0110-0000 20-04-443-034-0000 17-34-326-019-0000 20-09-200-021-0000 17-34-321-003-0000 20-09-200-021-0000 20-03-418-047-0000 20-16-204-059-0000 20-09-416-061-0000 20-09-416-080-0000 20-09-318-021-0000 20-09-318-021-0000 20-09-318-021-0000 20-09-318-021-0000 20-09-318-021-0000 20-09-222-060-0000 | 5309 S PRAIRIE AVE 4760 S PRINCETON AVE 4413 S CALUMET AVE 4413 S CALUMET AVE 4450 S CALUMET AVE 123 W 46TH PL 3841 S GIES AVE 5029 S CALUMET AVE 4728 S SHIELDS AVE 3807 S STATE ST 626 E 46TH ST 5644 S LA SALLE ST 5448 S PRINCETON AVE 5409 S SHIELDS AVE 4348 G SARFIELD BLVD 5001 S PRINCETON AVE 5349 S UNION AVE 4741 S INDIANA AVE 4721 S INDIANA AVE | Owned by City | RM-5 RS-3 RM-5 RM-5 RM-5 RM-5 RM-5 RS-3 C1-3 RT-4 B3-1 RS-3 RS-3 RS-3 RS-3 RS-3 RS-3 RS-3 RS-3 | 3 WASHINGTON PARK 3 FULLER PARK 3 GRAND BOULEVARD 3 GRAND BOULEVARD 3 FULLER PARK 3 DOUGLAS 3 GRAND BOULEVARD 3 FULLER PARK 3 DOUGLAS 3 GRAND BOULEVARD 3 GRAND BOULEVARD 3 ENGLEWOOD 4 FULLER PARK 3 FULLER PARK 3 FULLER PARK 3 WASHINGTON PARK 5 FULLER PARK 3 IN WASHINGTON PARK 5 FULLER PARK 5 FULLER PARK 7 FULLER PARK | Partially Verified - Unverified - | - - - - - |
| 20-09-201-060-0000 20-03-311-010-0000 20-03-311-010-0000 20-04-443-034-0000 17-34-326-019-0000 20-09-200-021-0000 20-09-200-021-0000 20-03-418-047-0000 20-03-418-047-0000 20-09-414-042-00000 20-09-414-040-0000 20-09-416-061-0000 20-09-318-021-0000 20-09-318-021-0000 20-09-318-021-0000 20-09-318-021-0000 20-09-318-021-0000 20-09-318-021-0000 20-09-318-021-0000 20-09-219-001-0000 20-09-219-001-0000 20-09-219-001-0000 20-09-211-004-0000 20-09-211-004-0000 | 5309 S PRAIRIE AVE 4760 S PRINCETON AVE 4431 S CALUMET AVE 4430 S CALUMET AVE 123 W 46TH PL 3841 S GIES AVE 5029 S CALUMET AVE 4728 S SHIELDS AVE 3807 S STATE ST 626 E 46TH ST 5644 S LA SALLE ST 5344 S SHIELDS AVE 5408 S PRINCETON AVE 5408 S PRINCETON AVE 5409 S SHIELDS AVE 343 E GARFIELD BLVD 5001 S PRINCETON AVE 5471 S VINION AVE 4741 S INDIANN AVE 4742 S WELLS ST 317 W 48TH PL 1718 S DEARBORN ST | Owned by City | RM-5 RS-3 RM-5 RM-5 RM-5 RM-5 RM-5 RS-3 RT-4 B3-1 RS-3 RS-3 RS-3 RS-3 RS-3 RS-3 RS-3 RS-3 | 3 WASHINGTON PARK 3 FULLER PARK 3 GRAND BOULEVARD 3 GRAND BOULEVARD 3 FULLER PARK 3 DOUGLAS 3 GRAND BOULEVARD 3 FULLER PARK 3 DOUGLAS 3 GRAND BOULEVARD 3 FULLER PARK 4 FULLER PARK 5 FULLER PARK 5 FULLER PARK 6 FULLER PARK 7 FULLER PARK 7 FULLER PARK 8 FULLER PARK 9 FULLER PARK 1 FULLER PARK 1 FULLER PARK 2 FULLER PARK 3 FULLER PARK 3 FULLER PARK 3 NEW CITY 3 GRAND BOULEVARD 4 FULLER PARK 5 FULLER PARK 6 FULLER PARK 7 FULLER PARK | Partially Verified - Unverified - Partially Verified - Unverified - Partially Verified - Unverified - | - - - - - |
| 20-92-201-060-0000 20-03-311-0110-0000 20-03-311-0110-0000 20-04-443-034-0000 17-34-326-019-0000 20-09-200-021-0000 20-09-200-021-0000 20-03-418-047-0000 20-03-418-047-0000 20-03-416-061-0000 20-09-416-061-0000 20-09-416-061-0000 20-09-318-021-0000 20-09-318-021-0000 20-09-318-021-0000 20-09-318-021-0000 20-09-318-021-0000 20-09-211-004-0000 20-09-211-004-0000 20-09-211-004-0000 20-09-211-004-0000 20-09-211-004-0000 20-09-218-004-0000 20-09-218-004-0000 | 5309 S PRAIRIE AVE 4760 S PRINCETON AVE 4413 S CALUMET AVE 4450 S CALUMET AVE 123 W 46TH PL 3841 S GIES AVE 5029 S CALUMET AVE 4728 S SHIELDS AVE 3807 S STATE ST 626 E 46TH ST 5644 S LA SALLE ST 5344 S SHIELDS AVE 5408 S PRINCETON AVE 5408 S PRINCETON AVE 5409 S SHIELDS AVE 343 E GARFIELD BLVD 5001 S PRINCETON AVE 4741 S INDIANA AVE 4741 S INDIANA AVE 4224 S WELLS ST 317 W 48TH PL 1718 S DEARBORN ST 442 E 43RD ST 5009 S SHIELDS AVE 5006 S PRINCETON AVE | Owned by City | RM-5 RS-3 RM-5 RM-5 RM-5 RM-5 RM-5 RS-3 RT-4 B3-1 RS-3 RS-3 RS-3 RS-3 RS-3 RS-3 RS-3 RS-3 | 3 WASHINGTON PARK 3 FULLER PARK 3 GRAND BOULEVARD 3 GRAND BOULEVARD 3 FULLER PARK 3 DOUGLAS 3 GRAND BOULEVARD 3 FULLER PARK 3 DOUGLAS 3 GRAND BOULEVARD 3 FULLER PARK 3 NEW CITY 3 GRAND BOULEVARD 4 FULLER PARK 3 NEW CITY 3 GRAND BOULEVARD 4 FULLER PARK 3 FULLER PARK | Partially Verified - Unverified - Partially Verified - Unverified - Partially Verified - Unverified - Unverified - Unverified - Partially Verified - Unverified - | - - - - - |
| 20-9-201-060-0000 20-03-311-011-0000 20-03-311-011-0000 20-04-443-034-0000 17-34-326-019-0000 20-09-200-021-0000 17-34-321-003-0000 20-09-200-021-0000 20-09-414-022-0000 20-09-414-080-0000 20-09-416-061-0000 20-09-318-021-0000 20-09-318-021-0000 20-09-318-021-0000 20-09-219-001-0000 20-09-219-001-0000 20-09-219-001-0000 20-09-218-022-0000 20-09-218-0000 20-09-218-0000 20-09-218-0000 20-09-218-0000 20-09-218-0000 20-09-218-0000 20-09-218-00000 20-09-218-0000 | 5309 S PRAIRIE AVE 4760 S PRINCETON AVE 4413 S CALUMET AVE 4413 S CALUMET AVE 4450 S CALUMET AVE 123 W 46TH PL 3841 S GIES AVE 5029 S CALUMET AVE 5029 S CALUMET AVE 4728 S SHIELDS AVE 3807 S STATE ST 626 E 46TH ST 5644 S LA SALLE ST 5344 S SHIELDS AVE 5408 S PRINCETON AVE 5409 S SHIELDS AVE 343 E GARFIELD BLVD 5001 S PRINCETON AVE 5349 S UNION AVE 4741 S INDIANA AVE 4224 S WELLS ST 317 W 48TH PL 1718 S DEARBORN ST 442 E 43RD ST 5009 S SHIELDS AVE 5016 S PRINCETON AVE 5016 S SHIELDS AVE | Owned by City | RM-5 RS-3 RM-5 RM-5 RM-5 RM-5 RM-5 RS-3 RT-4 B3-1 RS-3 RS-3 RS-3 RS-3 RS-3 RS-3 RS-3 RS-3 | 3 WASHINGTON PARK 3 FULLER PARK 3 GRAND BOULEVARD 3 GRAND BOULEVARD 3 FULLER PARK 3 DOUGLAS 3 GRAND BOULEVARD 3 FULLER PARK 3 DOUGLAS 3 GRAND BOULEVARD 3 ENGLEWOOD 3 FULLER PARK 3 FULLER PARK 3 FULLER PARK 3 FULLER PARK 3 WASHINGTON PARK 5 FULLER PARK 3 INGER SOUTH SIDE 5 GRAND BOULEVARD 3 FULLER PARK | Partially Verified - Unverified - Unverified - Unverified - Unverified - Partially Verified - Partially Verified - Unverified - | - - - - - |
| 20-09-201-060-0000 20-03-311-010-0000 20-03-311-010-0000 20-03-311-0028-0000 20-04-443-034-0000 17-34-326-019-0000 20-19-200-021-0000 17-34-321-003-0000 20-09-200-021-0000 20-09-414-047-0000 20-09-416-061-0000 20-09-416-061-0000 20-09-416-080-0000 20-15-104-010-0000 20-09-318-021-0000 20-09-213-0000 20-09-213-0000 20-09-213-0000 20-09-213-00000 20-09-213-00000 20-09-213-00000 20-09-213-00000 20-09-213-00000 20-09-213-00000 20-09-213-000000 20-09-213-000000 20-09-213-00000000000000000000000000000000000 | 5309 S PRAIRIE AVE 4760 S PRINCETON AVE 4413 S CALUMET AVE 4430 S CALUMET AVE 123 W 46TH PL 3841 S GILES AVE 5029 S CALUMET AVE 4728 S SHIELDS AVE 3807 S STATE ST 626 E 46TH ST 5344 S SHIELDS AVE 5408 S PRINCETON AVE 5408 S PRINCETON AVE 5409 S SHIELDS AVE 343 E GARFIELD BLVD 5001 S PRINCETON AVE 4741 S INDIANA AVE 4224 S WELLS ST 317 W 48TH PL 1718 S DEARBORN ST 442 E 43RD ST 5009 S SHIELDS AVE 5016 S PRINCETON AVE 5316 S PRINCETON AVE 5316 S WELLS ST 317 W 48TH PL 1718 S DEARBORN ST 442 E 43RD ST 5009 S SHIELDS AVE 5016 S PRINCETON AVE 5314 S WABASH AVE 5314 S WABASH AVE | Owned by City | RM-5 RS-3 RM-5 RM-5 RM-5 RM-5 RS-3 C1-3 RT-4 B3-1 RS-3 RS-3 RS-3 RS-3 RS-3 RS-3 RM-5 RS-3 RS-3 RS-3 RS-3 RS-3 RS-3 RS-3 RS-3 | 3 WASHINGTON PARK 3 FULLER PARK 3 GRAND BOULEVARD 3 FULLER PARK 3 DOUGLAS 3 GRAND BOULEVARD 3 FULLER PARK 3 FULLER PARK 3 FULLER PARK 3 WASHINGTON PARK 3 FULLER PARK 3 NEW CITT 3 GRAND BOULEVARD 3 FULLER PARK 3 NEW CITT 3 GRAND BOULEVARD 4 FULLER PARK 5 FULLER PARK 5 FULLER PARK 6 FULLER PARK 7 FULLER PARK 7 FULLER PARK 8 FULLER PARK 9 FULLER PARK 1 FULLER PARK 1 FULLER PARK 1 FULLER PARK 2 FULLER PARK 3 FULLER PARK 3 FULLER PARK 4 FULLER PARK 5 FULLER PARK 5 FULLER PARK 5 FULLER PARK 6 FULLER PARK 7 FULLER PARK 7 FULLER PARK 8 FULLER PARK 8 FULLER PARK 9 FULLER PARK | Partially Verified - Unverified - Unverified - Unverified - Partially Verified - Unverified - | - - - - - |
| 20-9-201-060-0000 20-03-311-0110-0000 20-03-311-0110-0000 20-04-443-034-0000 17-34-326-019-0000 20-09-200-021-0000 20-09-200-021-0000 20-09-414-022-0000 20-09-414-0402-0000 20-09-414-040-0000 20-09-418-047-0000 20-09-418-047-0000 20-09-318-021-0000 20-09-318-021-0000 20-09-318-021-0000 20-09-318-021-0000 20-09-219-001-0000 20-09-219-001-0000 20-09-219-001-0000 20-09-219-001-0000 20-09-219-001-0000 20-09-219-001-0000 20-09-219-001-0000 20-09-219-001-0000 20-09-219-001-0000 20-09-219-001-0000 20-09-218-027-0000 20-09-218-027-0000 20-09-218-027-0000 20-09-218-027-0000 20-09-218-027-0000 20-09-218-027-0000 20-09-417-053-0000 20-09-417-053-0000 20-09-417-053-0000 | 5309 S PRAIRIE AVE 4760 S PRINCETON AVE 4413 S CALUMET AVE 4450 S CALUMET AVE 123 W 46TH PL 3841 S GIES AVE 5029 S CALUMET AVE 4728 S SHIELDS AVE 3807 S STATE ST 626 E 46TH ST 5644 S LA SALLE ST 5344 S SHIELDS AVE 5408 S PRINCETON AVE 5408 S PRINCETON AVE 5409 S SHIELDS AVE 343 E GARFIELD BLVD 5001 S PRINCETON AVE 4741 S INDIANA AVE 4741 S INDIANA AVE 4724 S WELLS ST 317 W 48TH PL 1718 S DEARBORN ST 442 E 43RD ST 5009 S SHIELDS AVE 5016 S PRINCETON AVE 5314 S WABASH AVE 5314 S WABLS ST 5443 S STEWART AVE | Owned by City | RM-5 RS-3 RM-5 RM-5 RM-5 RM-5 RM-5 RS-3 RT-4 B3-1 RS-3 RS-3 RS-3 RS-3 RS-3 RS-3 RS-3 RS-3 | 3 WASHINGTON PARK 3 FULLER PARK 3 GRAND BOULEVARD 3 GRAND BOULEVARD 3 FULLER PARK 3 DOUGLAS 3 GRAND BOULEVARD 3 FULLER PARK 3 DOUGLAS 3 GRAND BOULEVARD 3 FULLER PARK 3 NEW CITY 3 GRAND BOULEVARD 4 FULLER PARK 3 NEW CITY 3 GRAND BOULEVARD 4 FULLER PARK 3 FULLER PARK 3 FULLER PARK 4 FULLER PARK 5 FULLER PARK 5 FULLER PARK 6 FULLER PARK 7 FULLER PARK | Partially Verified - Unverified - Partially Verified - Unverified - Partially Verified - Unverified - | - - - - - |
| 20-9-201-060-0000 20-03-311-011-0000 20-03-311-011-0000 20-03-410-028-0000 20-04-443-034-0000 17-34-326-019-0000 20-09-200-021-0000 17-34-321-003-0000 20-09-200-021-0000 20-09-416-061-0000 20-09-416-061-0000 20-09-416-061-0000 20-09-318-021-0000 20-09-318-021-0000 20-09-219-001-0000 20-09-219-001-0000 20-09-218-027-0000 20-09-218-027-0000 20-09-218-0000 20-09-218-0000 20-09-218-0000 20-09-218-0000 20-09-218-0000 20-09-218-0000 20-09-218-00000 20-09-218-0000 20-09-218-0000 20-09-218-0000 20-09-218-0000 20-09-218-0000 20-09-218-0000 20-09-218-0000 20-09-218-0000 20-09-218-0000 20-09-417-053-0000 20-09-417-053-0000 20-09-417-053-0000 | 5309 S PRAIRIE AVE 4760 S PRINCETON AVE 4413 S CALUMET AVE 4413 S CALUMET AVE 4450 S CALUMET AVE 123 W 46TH PL 3841 S GIES AVE 5029 S CALUMET AVE 5029 S CALUMET AVE 4728 S SHIELDS AVE 3807 S STATE ST 626 E 46TH ST 5644 S LA SALLE ST 5344 S SHIELDS AVE 5408 S PRINCETON AVE 5409 S SHIELDS AVE 343 E GARFIELD BLVD 5001 S PRINCETON AVE 5349 S UNION AVE 4741 S INDIANA AVE 4224 S WELLS ST 317 W 48TH PL 1718 S DEARBORN ST 442 E 43RD ST 5009 S SHIELDS AVE 3549 S SHIELDS AVE 3541 S WABRABORN ST 442 E 43RD ST 5009 S SHIELDS AVE 5344 S WELLS ST 3144 S WELLS ST 3154 S WABASH AVE 3544 S WELLS ST 3443 S STEWART AVE 4433 S STEWART AVE 4624 S ST LAWRENCE AVE | Owned by City | RM-5 RS-3 RM-5 RM-5 RM-5 RM-5 RM-5 RM-5 RM-5 RS-3 RT-4 B3-1 RS-3 RS-3 RS-3 RS-3 RS-3 RS-3 RS-3 RS-3 | 3 WASHINGTON PARK 3 FULLER PARK 3 GRAND BOULEVARD 3 GRAND BOULEVARD 3 FULLER PARK 3 DOUGLAS 3 GRAND BOULEVARD 3 FULLER PARK 3 DOUGLAS 3 GRAND BOULEVARD 3 ENGLEWOOD 5 FULLER PARK 3 FULLER PARK 3 FULLER PARK 3 FULLER PARK 3 FULLER PARK 4 FULLER PARK 5 FULLER PARK 7 FULLER PARK 7 FULLER PARK 8 FULLER PARK 9 GRAND BOULEVARD 1 GRAND BOULEVARD 1 GRAND BOULEVARD 1 FULLER PARK 3 FULLER PARK 5 FULLER PARK 6 FULLER PARK 7 FULLER PARK | Partially Verified - Unverified - Unverified - Unverified - Unverified - Partially Verified - Unverified - Unverified - Partially Verified - Unverified - | - - - - - |
| 20-9-201-060-0000 20-03-311-0110-0000 20-03-311-0110-0000 20-04-443-034-0000 17-34-326-019-0000 20-09-200-021-0000 20-09-200-021-0000 20-09-414-022-0000 20-09-414-0402-0000 20-09-414-040-0000 20-09-418-047-0000 20-09-418-047-0000 20-09-318-021-0000 20-09-318-021-0000 20-09-318-021-0000 20-09-318-021-0000 20-09-219-001-0000 20-09-219-001-0000 20-09-219-001-0000 20-09-219-001-0000 20-09-219-001-0000 20-09-219-001-0000 20-09-219-001-0000 20-09-219-001-0000 20-09-219-001-0000 20-09-219-001-0000 20-09-218-027-0000 20-09-218-027-0000 20-09-218-027-0000 20-09-218-027-0000 20-09-218-027-0000 20-09-218-027-0000 20-09-417-053-0000 20-09-417-053-0000 20-09-417-053-0000 | 5309 S PRAIRIE AVE 4760 S PRINCETON AVE 4413 S CALUMET AVE 4450 S CALUMET AVE 123 W 46TH PL 3841 S GIES AVE 5029 S CALUMET AVE 4728 S SHIELDS AVE 3807 S STATE ST 626 E 46TH ST 5644 S LA SALLE ST 5344 S SHIELDS AVE 5408 S PRINCETON AVE 5408 S PRINCETON AVE 5409 S SHIELDS AVE 343 E GARFIELD BLVD 5001 S PRINCETON AVE 4741 S INDIANA AVE 4741 S INDIANA AVE 4724 S WELLS ST 317 W 48TH PL 1718 S DEARBORN ST 442 E 43RD ST 5009 S SHIELDS AVE 5016 S PRINCETON AVE 5314 S WABASH AVE 5314 S WABLS ST 5443 S STEWART AVE | Owned by City | RM-5 RS-3 RM-5 RM-5 RM-5 RM-5 RM-5 RS-3 RT-4 B3-1 RS-3 RS-3 RS-3 RS-3 RS-3 RS-3 RS-3 RS-3 | 3 WASHINGTON PARK 3 FULLER PARK 3 GRAND BOULEVARD 3 GRAND BOULEVARD 3 FULLER PARK 3 DOUGLAS 3 GRAND BOULEVARD 3 FULLER PARK 3 DOUGLAS 3 GRAND BOULEVARD 3 FULLER PARK 3 NEW CITY 3 GRAND BOULEVARD 4 FULLER PARK 3 NEW CITY 3 GRAND BOULEVARD 4 FULLER PARK 3 FULLER PARK 3 FULLER PARK 4 FULLER PARK 5 FULLER PARK 5 FULLER PARK 6 FULLER PARK 7 FULLER PARK | Partially Verified - Unverified - Partially Verified - Unverified - Partially Verified - Unverified - | - - - - - |
| 20-09-201-060-0000 20-03-311-010-0000 20-03-311-010-0000 20-03-311-0028-0000 20-04-443-034-0000 17-34-326-019-0000 20-19-200-021-0000 17-34-321-003-0000 20-09-200-021-0000 20-09-414-022-0000 20-09-416-061-0000 20-09-416-061-0000 20-09-416-080-0000 20-103-010-0000 20-09-218-001-0000 20-09-218-001-0000 20-09-218-001-0000 20-09-218-004-022-0000 20-09-218-004-0000 20-09-218-004-0000 20-09-218-004-0000 20-09-218-004-0000 20-09-218-004-0000 20-09-218-004-0000 20-09-417-053-0000 20-09-417-053-0000 20-09-417-053-0000 20-09-417-052-0000 | 5309 S PRAIRIE AVE 4760 S PRINCETON AVE 4413 S CALUMET AVE 4430 S CALUMET AVE 123 W 46TH PL 3841 S GILES AVE 5029 S CALUMET AVE 4728 S SHIELDS AVE 3807 S STATE ST 626 E 46TH ST 5444 S LA SALLE ST 5344 S SHIELDS AVE 5408 S PRINCETON AVE 5408 S PRINCETON AVE 5409 S SHIELDS AVE 343 E GARFIELD BLVD 5001 S PRINCETON AVE 4741 S INDIANA AVE 4224 S WELLS ST 317 W 48TH PL 1718 S DEARBORN ST 442 E 43RD ST 5009 S SHIELDS AVE 5016 S PRINCETON AVE 5314 S WABASH AVE 5344 S WELLS ST 4438 S STEWART AVE 4624 S ST LAWRENCE AVE 5413 S STEWART AVE 4624 S ST LAWRENCE AVE 5415 S PRINCETON AVE | Owned by City | RM-5 RS-3 RM-5 RM-5 RM-5 RM-5 RM-5 RS-3 RT-4 RS-3 RS-3 RS-3 RS-3 RS-3 RS-3 RS-3 RS-3 | 3 WASHINGTON PARK 3 FULLER PARK 3 GRAND BOULEVARD 3 GRAND BOULEVARD 3 FOR AND BOULEVARD 3 FULLER PARK 3 DOUGLAS 3 GRAND BOULEVARD 3 FULLER PARK 3 DOUGLAS 3 GRAND BOULEVARD 3 FULLER PARK 3 FULLER PARK 3 FULLER PARK 3 FULLER PARK 3 WASHINGTON PARK 3 FULLER PARK 3 FULLER PARK 3 REW CITY 3 GRAND BOULEVARD 3 FULLER PARK 3 NEW CITY 3 GRAND BOULEVARD 3 FULLER PARK 4 FULLER PARK 5 FULLER PARK 5 FULLER PARK 5 FULLER PARK 5 FULLER PARK 6 FULLER PARK 7 FULLER PARK 7 FULLER PARK 8 FULLER PARK 9 FULLER PARK | Partially Verified - Unverified - Unverified - Unverified - Unverified - Unverified - Partially Verified - Unverified - Unverified - Partially Verified - Unverified - | - - - - - |
| 20-92-201-060-0000 20-03-311-0110-0000 20-03-311-0110-0000 20-04-443-034-0000 17-34-326-019-0000 20-09-200-021-0000 20-09-200-021-0000 20-09-414-022-0000 20-09-414-0402-0000 20-09-414-040-0000 20-09-416-061-0000 20-09-318-021-0000 20-09-318-021-0000 20-09-318-021-0000 20-09-318-021-0000 20-09-318-021-0000 20-09-219-001-0000 20-09-219-001-0000 20-09-219-001-0000 20-09-218-00000 20-09-218-00000 20-09-218-00000 20-09-218-00000 20-09-218-00000 20-09-218-00000 20-09-218-00000 20-09-218-00000 20-09-417-053-00000 20-09-417-053-00000 20-09-417-053-00000 20-09-417-028-00000 20-09-417-028-00000 20-09-417-028-00000 20-09-417-028-00000 20-09-417-028-00000 20-09-417-028-00000 20-09-417-028-00000 20-09-417-028-00000 20-09-417-028-00000 | 5309 S PRAIRIE AVE 4760 S PRINCETON AVE 4413 S CALUMET AVE 4430 S CALUMET AVE 123 W 46TH PL 5029 S CALUMET AVE 5029 S CALUMET AVE 5029 S CALUMET AVE 5039 S CALUMET AVE 5048 S SHIELDS AVE 5048 S SHELDS AVE 5048 S PRINCETON AVE 5408 S PRINCETON AVE 5408 S PRINCETON AVE 5409 S SHELDS AVE 5010 S PRINCETON AVE 5401 S PRINCETON AVE 5401 S PRINCETON AVE 5402 S SHELDS AVE 5403 S SHELDS AVE 5403 S SHELDS AVE 5403 S PRINCETON AVE 5404 S WELLS ST 517 W 48TH PL 1718 S DEARBORN ST 442 E 43RD ST 5009 S SHELDS AVE 5016 S PRINCETON AVE 5314 S WABASH AVE 5314 S WABASH AVE 5314 S WABASH AVE 5314 S TLAWRENCE AVE 5411 S PRINCETON AVE 5526 S PERRY AVE 4525 E 4STH PL | Owned by City | RM-5 RS-3 RM-5 RM-5 RM-5 RM-5 RM-5 RM-5 RM-5 RS-3 RT-4 B3-1 RS-3 RS-3 RS-3 RS-3 RS-3 RS-3 RS-3 RS-3 | 3 WASHINGTON PARK 3 FULLER PARK 3 GRAND BOULEVARD 3 GRAND BOULEVARD 3 GRAND BOULEVARD 3 FULLER PARK 3 DOUGLAS 3 GRAND BOULEVARD 3 FULLER PARK 3 DOUGLAS 3 GRAND BOULEVARD 3 FULLER PARK 3 FULLER PARK 3 FULLER PARK 3 FULLER PARK 3 WASHINGTON PARK 3 FULLER PARK 3 NEW CITY 3 GRAND BOULEVARD 3 FULLER PARK 3 NEW CITY 3 GRAND BOULEVARD 3 FULLER PARK 3 FULLER PARK 4 FULLER PARK 5 FULLER PARK 5 FULLER PARK 6 FULLER PARK 7 FULLER PARK 8 FULLER PARK 9 FULLER PARK | Partially Verified - Unverified - Unverified - Unverified - Unverified - Unverified - Partially Verified - Unverified - Partially Verified - Unverified - Partially Verified - | - - - - - |
| 20-92-201-060-0000 20-03-311-0110-0000 20-03-311-0110-0000 20-04-443-034-0000 17-34-326-019-0000 20-09-200-021-0000 20-09-200-021-0000 20-09-418-047-0000 20-09-414-022-0000 20-09-416-061-0000 20-09-416-061-0000 20-09-416-061-0000 20-09-318-021-0000 20-09-318-021-0000 20-09-318-021-0000 20-09-318-021-0000 20-09-318-021-0000 20-09-219-001-0000 20-09-219-001-0000 20-09-218-00000 20-09-218-00000 20-09-218-00000 20-09-218-00000 20-09-218-00000 20-09-417-053-00000 20-09-417-053-00000 20-09-417-053-00000 20-09-417-053-00000 20-09-417-053-00000 20-09-417-053-00000 20-09-417-053-00000 20-09-417-053-00000 20-09-417-053-00000 20-09-417-053-00000 20-09-417-053-00000 20-09-417-053-00000 20-09-417-053-00000 20-09-417-053-00000 20-09-417-053-00000 20-09-417-053-00000 20-09-417-053-00000 20-09-417-053-00000 20-09-417-053-00000 20-09-417-053-00000 20-09-417-053-00000 | 5309 S PRAIRIE AVE 4760 S PRINCETON AVE 4413 S CALUMET AVE 4450 S CALUMET AVE 123 W 46TH PL 3841 S GIES AVE 5029 S CALUMET AVE 4728 S SHIELDS AVE 3807 S STATE ST 626 E 46TH ST 5644 S LA SALLE ST 5344 S SHIELDS AVE 5408 S PRINCETON AVE 5408 S PRINCETON AVE 5409 S SHIELDS AVE 343 E GARFIELD BLVD 5001 S PRINCETON AVE 5415 S PRINCETON AVE 5424 S WELLS ST 317 W 48TH PL 1718 S DEARBORN ST 442 E 43RD ST 5009 S SHIELDS AVE 5016 S PRINCETON AVE 5344 S WELLS ST 4438 S ST EVENET ST 4441 S ST STEWART AVE 4624 S ST LAWRENCE AVE 4624 S ST LAWRENCE AVE 5411 S PRINCETON AVE 5526 S PERRY AVE 425 E 45TH PL 4951 S PRINCETON AVE 5526 S PERRY AVE 4626 S S A SALLE ST | Owned by City | RM-5 RS-3 RM-5 RM-5 RM-5 RM-5 RM-5 RM-5 RM-5 RS-3 RT-4 B3-1 RS-3 RS-3 RS-3 RS-3 RS-3 RS-3 RS-3 RS-3 | 3 WASHINGTON PARK 3 FULLER PARK 3 GRAND BOULEVARD 3 GRAND BOULEVARD 3 GRAND BOULEVARD 3 FULLER PARK 3 DOUGLAS 3 GRAND BOULEVARD 3 FULLER PARK 3 DOUGLAS 3 GRAND BOULEVARD 3 FULLER PARK 3 NEW CITY 3 GRAND BOULEVARD 3 GRAND BOULEVARD 3 FULLER PARK 3 NEM SOUTH SIDE 3 GRAND BOULEVARD 3 FULLER PARK 3 GRAND BOULEVARD 3 FULLER PARK 3 FULLER PARK 3 FULLER PARK 3 GRAND BOULEVARD 3 FULLER PARK 3 FULLER PARK 3 FULLER PARK 3 GRAND BOULEVARD 3 FULLER PARK | Partially Verified - Unverified - Unverified - Unverified - Unverified - Partially Verified - Partially Verified - Partially Verified - Unverified - Partially Verified - | - - - - - |
| 20-9-201-060-0000 20-03-311-011-0000 20-03-311-010-0000 20-03-410-028-0000 20-04-443-034-0000 17-34-326-019-0000 20-09-200-021-0000 17-34-321-003-0000 20-09-200-021-0000 20-09-416-081-0000 20-09-416-081-0000 20-09-416-081-0000 20-09-318-021-0000 20-09-318-021-0000 20-09-219-001-0000 20-09-219-001-0000 20-09-218-027-0000 20-09-218-027-0000 20-09-218-0000 20-09-218-0000 20-09-218-0000 20-09-218-0000 20-09-218-0000 20-09-218-0000 20-09-218-00000 20-09-218-0000 20-09-218-0000 20-09-218-0000 20-09-218-0000 20-09-218-0000 20-09-218-0000 20-09-218-0000 20-09-218-0000 20-09-218-0000 20-09-218-027-0000 20-09-218-027-0000 20-09-218-027-0000 20-09-218-027-0000 20-09-218-027-0000 20-09-218-027-0000 20-09-218-027-0000 20-09-218-027-0000 20-09-218-027-0000 20-09-218-028-0000 20-09-218-028-0000 20-09-218-028-0000 20-09-218-038-0000 20-09-218-038-0000 20-09-218-048-0000 | 5309 S PRAIRIE AVE 4760 S PRINCETON AVE 4413 S CALUMET AVE 4413 S CALUMET AVE 4413 S CALUMET AVE 123 W 46TH PL 3841 S GILES AVE 5029 S CALUMET AVE 4728 S SHIELDS AVE 3807 S STATE ST 626 E 46TH ST 5444 S LA SALLE ST 5344 S S PRINCETON AVE 5408 S PRINCETON AVE 5408 S PRINCETON AVE 5408 S PRINCETON AVE 5409 S SHIELDS AVE 343 E GARFIELD BLVD 5001 S PRINCETON AVE 4741 S INDIANA AVE 4224 S WELLS ST 317 W 48TH PL 1718 S DEARBORN ST 442 E 43RD ST 5009 S SHIELDS AVE 5344 S WELLS ST 4433 S STEWART AVE 4624 S T LAWRENCE AVE 5414 S WELLS ST 4433 S STEWART AVE 4624 S ST LAWRENCE AVE 5411 S PRINCETON AVE 5526 S PERRY AVE 425 E 4STH PL 4951 S PRINCETON AVE 5526 S PERRY AVE 425 E 4STH PL 4951 S PRINCETON AVE 5526 S PERRY AVE 425 E 4STH PL 4951 S PRINCETON AVE 5602 S LA SALLE ST 309 W 53RD ST | Owned by City | RM-5 RS-3 RM-5 RM-5 RM-5 RM-5 RM-5 RM-5 RM-5 RS-3 RT-4 RS-3 RS-3 RS-3 RS-3 RS-3 RM-5 RS-3 RS-3 RS-3 RS-3 RS-3 RS-3 RS-3 RS-3 | 3 WASHINGTON PARK 3 FULLER PARK 3 GRAND BOULEVARD 3 FULLER PARK 3 FULLER PARK 3 FULLER PARK 3 FULLER PARK 4 FULLER PARK 5 FULLER PARK 6 FULLER PARK 7 FULLER PARK 8 FULLER PARK 9 FULLER PARK 1 FULLER PARK 1 FULLER PARK 1 FULLER PARK 2 FULLER PARK 3 FULLER PARK 3 FULLER PARK 4 FULLER PARK 5 FULLER PARK 6 GRAND BOULEVARD 7 FULLER PARK 7 FULLER PARK 8 FULLER PARK 9 FULLER PARK | Partially Verified - Unverified - Partially Verified - Unverified - Unverified - Partially Verified - Unverified - Partially Verified - | - - - - - |
| 20-92-201-060-0000 20-03-311-0110-0000 20-03-311-0110-0000 20-04-443-034-0000 17-34-326-019-0000 20-09-200-021-0000 20-09-200-021-0000 20-09-418-047-0000 20-09-414-022-0000 20-09-416-061-0000 20-09-416-061-0000 20-09-416-061-0000 20-09-318-021-0000 20-09-318-021-0000 20-09-318-021-0000 20-09-318-021-0000 20-09-318-021-0000 20-09-219-001-0000 20-09-219-001-0000 20-09-218-00000 20-09-218-00000 20-09-218-00000 20-09-218-00000 20-09-218-00000 20-09-417-053-00000 20-09-417-053-00000 20-09-417-053-00000 20-09-417-053-00000 20-09-417-053-00000 20-09-417-053-00000 20-09-417-053-00000 20-09-417-053-00000 20-09-417-053-00000 20-09-417-053-00000 20-09-417-053-00000 20-09-417-053-00000 20-09-417-053-00000 20-09-417-053-00000 20-09-417-053-00000 20-09-417-053-00000 20-09-417-053-00000 20-09-417-053-00000 20-09-417-053-00000 20-09-212-035-00000 20-09-212-035-00000 | 5309 S PRAIRIE AVE 4760 S PRINCETON AVE 4413 S CALUMET AVE 4450 S CALUMET AVE 123 W 46TH PL 3841 S GIES AVE 5029 S CALUMET AVE 4728 S SHIELDS AVE 3807 S STATE ST 626 E 46TH ST 5644 S LA SALLE ST 5344 S SHIELDS AVE 5408 S PRINCETON AVE 5408 S PRINCETON AVE 5409 S SHIELDS AVE 343 E GARFIELD BLVD 5001 S PRINCETON AVE 5415 S PRINCETON AVE 5424 S WELLS ST 317 W 48TH PL 1718 S DEARBORN ST 442 E 43RD ST 5009 S SHIELDS AVE 5016 S PRINCETON AVE 5344 S WELLS ST 4438 S ST EVENET ST 4441 S ST STEWART AVE 4624 S ST LAWRENCE AVE 4624 S ST LAWRENCE AVE 5411 S PRINCETON AVE 5526 S PERRY AVE 425 E 45TH PL 4951 S PRINCETON AVE 5526 S PERRY AVE 4626 S S A SALLE ST | Owned by City | RM-5 RS-3 RM-5 RM-5 RM-5 RM-5 RM-5 RM-5 RM-5 RS-3 RT-4 B3-1 RS-3 RS-3 RS-3 RS-3 RS-3 RS-3 RS-3 RS-3 | 3 WASHINGTON PARK 3 FULLER PARK 3 GRAND BOULEVARD 3 GRAND BOULEVARD 3 GRAND BOULEVARD 3 FULLER PARK 3 DOUGLAS 3 GRAND BOULEVARD 3 FULLER PARK 3 DOUGLAS 3 GRAND BOULEVARD 3 FULLER PARK 3 NEW CITY 3 GRAND BOULEVARD 3 GRAND BOULEVARD 3 FULLER PARK 3 NEM SOUTH SIDE 3 GRAND BOULEVARD 3 FULLER PARK 3 GRAND BOULEVARD 3 FULLER PARK 3 FULLER PARK 3 FULLER PARK 3 GRAND BOULEVARD 3 FULLER PARK 3 FULLER PARK 3 FULLER PARK 3 GRAND BOULEVARD 3 FULLER PARK | Partially Verified - Unverified - Unverified - Unverified - Unverified - Partially Verified - Partially Verified - Partially Verified - Unverified - Partially Verified - | - - - - - |

| 20-03-122-035-0000 | | | | | | |
|--------------------------------------------------------------------------------------------------------------------------------------------------------------------------------------------------------------------------------------------------------------------------------------------------------------------------------------------------------------------------------------------------------------------------------------------------------------------------------------------------------------------------------------------------------------------------------------------------------------------------------------------------------------------------------------------------------------------------------------------------------------------------------------------------------------------------------------------------------------------------------------------------------------------------------------------------------------------------------------------------------------------------------------------------------------------------------------------------------------------------------------------------------------------------------------------------------------------------------------------------------------------------------------------------------------------------------------------------------------------------------------------------------------------------------------------------------------------------------------------------------------------------------------------------------------------------------------------------------------------------------------------------------------------------------------------------------------------------------------------------------------------------------------------------------------------------------------------------------------------------------------------------------------------------------------------------------------------------------------------------------------------------------------------------------------------------------------------------------------------------------|--------------------------------------------------------------------------------------------------------------------------------------------------------------------------------------------------------------------------------------------------------------------------------------------------------------------------------------------------------------------------------------------------------------------------------------------------------------------------------------------------------------------------------------------------------------------------------------------------------------------------------------------------------------------------------------------------------------------------------------------------------------------------------------------------------------------------------------------------------------------------------------------------------------------------------------------------------------------------------------------------------------------------------------------------------------------------------------------------------------------------------------------------------------------------------------------------------------------------------------------------------------------------------------------------------------------------------------------------------------------------------------------------------------------------------------------------------------------------------------------------------------------------------------------------------------------------------------------------------------------------------------------------------------------------------------------------------------------------------------------------------------------------------------------------------------------------------------------------------------------------------------------------------------------------------------------------------------------------------------------------------------------------------------------------------------------------------------------------------------------------------|-------------------------------------------------------------------------------------------------------------------------------------------------------------------------------------------------------------------------------------------------------------------------------------------------------------------------------------------------------------------------------------------------------------------------------------------------------------------------------------------------------------------------------------------------------------------------------------------------------------------------------------------------------------------------------------------------------------------------------------------------------------------------------------------------------------------------------------------------------------------------------------------------------------------------------------------------------------------------------------------------------------------------------------------------------------------------------------------------------------------------------------------------------------------------------------------------------------------------------------------------------------------------------------------------------------------------------------------------------------------------------------------------------------------------------------------------------------------------------------------------------------------------------------------------------------------------------------------------------------------------------------------------------------------------------------------------------------------------------------------------------------------------------------------------------------------------------------|------------------------------------------------------------------------------------------------------------------------------------------------------|--------------------------------------------------------------------------------------------------------------------------------------------------------------------------------------------------------------------------------------------------------------------------------------------------------------------------------------------------------------------------------------------------------------------------------------------------------------------------------------------------------------------------------------------------------------------------------------------------------------------------------------------------------------------------------------------------------------------------------------------------------------------------------------------------------------------------------------------------------------------------------------------------------------------------------------------------------------------------------------------------------------------------------------------------------------------------------------------------------------------------------------------------------------------------------------------------------------------------------------------------------------------------------------------------------------------------------------------------------------------------------------------------------------------------------------------------------------------------------------------------------------------------------------------------------------------------------------------------------------------------------------------------------------------------------------------------------------------------------------------------------------------------------------------------------------------------------------------------------------------------------------------------------------------------------------------------------------------------------------------------------------------------------------------------------------------------------------------------------------------------------|--------------------------------------------------------------------------------------------------------------------------------------------------------------------------------------------------------------------------------------------------------------------------------------------------------------------------------------------------------------------------------------------------------------------------------------------------------------------------------------------------------------------------------------------------------------------------------------------------------------------------------------------------------------------------------------------------------------------------------------------------------------------------------------------------------------------------------------------------------------------------------------------------------------------------------------------------------------------------------------------------------------------------------------------------------------------------------------------------------------------------------------------------------------------------------------------------------------------------------------------------------------------------------------------------------------------------------------------------------------------------------------------------------------------------------------------------------------------------------------------------------------------------------------------------------------------------------------------------------------------------------------------------------------------------------------------------------------------------------------------------------------------------------------------------------------------------------------------------------------------------------------------------------------------------------------------------------------------------------------------------------------------------------------------------------------------------------------------------------------------------------|-----------------------|
| 20-03-122-033-0000 | 4226 S CALUMET AVE | Owned by City - | RM-5 | 3 GRAND BOULEVARD | Partially Verified - | - |
| 20-09-202-016-0000 | 4725 S PRINCETON AVE | Owned by City - | RS-3 | 3 FULLER PARK | Unverified - | - |
| 20-10-117-008-0000 | 4927 S CALUMET AVE | Owned by City - | RM-5 | 3 GRAND BOULEVARD | Partially Verified - | - |
| 20-16-207-026-0000 | 5619 S LAFAYETTE AVE | Owned by City - | RS-3 | 3 WASHINGTON PARK | Partially Verified - | - |
| 20-09-319-019-0000 | 5347 S LOWE AVE | Owned by City - | RS-3 | 3 NEW CITY | Unverified - | _ |
| 20-16-202-087-0000 | 5656 S WELLS ST | Owned by City - | RS-3 | 3 ENGLEWOOD | Unverified - | _ |
| 20-10-202-087-0000 | 49 E 47TH ST | | B3-2 | 3 GRAND BOULEVARD | Unverified - | - |
| | | Owned by City - | | | | - |
| 20-03-304-020-0000 | 4349 S PRAIRIE AVE | Owned by City - | RM-5 | 3 GRAND BOULEVARD | Partially Verified - | - |
| 20-03-303-026-0000 | 221 E 43RD ST | Owned by City - | B3-3 | 3 GRAND BOULEVARD | Partially Verified - | - |
| 20-03-418-018-0000 | 4521 S ST LAWRENCE AVE | Owned by City - | RT-4 | 3 GRAND BOULEVARD | Partially Verified - | - |
| 20-03-104-005-0000 | 301 E PERSHING RD | Owned by City - | B3-3 | 3 GRAND BOULEVARD | Unverified - | - |
| 20-16-204-043-0000 | 5550 S LA SALLE ST | Owned by City - | RS-3 | 3 ENGLEWOOD | Unverified - | - |
| 20-10-111-014-0000 | 4853 S CALUMET AVE | Owned by City - | RM-5 | 3 GRAND BOULEVARD | Partially Verified - | - |
| 20-10-116-015-0000 | 4955 S PRAIRIE AVE | Owned by City - | RM-5 | 3 GRAND BOULEVARD | Partially Verified - | _ |
| 20-09-202-032-0000 | 4765 S PRINCETON AVE | Owned by City - | RS-3 | 3 FULLER PARK | Unverified - | _ |
| 20-04-416-005-0000 | 4441 S PRINCETON AVE | | RS-3 | 3 FULLER PARK | Unverified - | |
| | | Owned by City - | | | | - |
| 17-34-301-017-0000 | 3500 S MICHIGAN AVE | Owned by City - | PD 627 | 3 DOUGLAS | Unverified - | - |
| 20-10-300-038-0000 | 5110 S WABASH AVE | Owned by City - | RT-4 | 3 WASHINGTON PARK | Partially Verified - | - |
| 20-09-416-024-0000 | 5407 S SHIELDS AVE | Owned by City - | RS-3 | 3 FULLER PARK | Unverified - | - |
| 20-09-218-017-0000 | 5039 S SHIELDS AVE | Owned by City - | RS-3 | 3 FULLER PARK | Unverified - | - |
| 20-03-400-064-0000 | 4334 S VINCENNES AVE | Owned by City - | RM-5 | 3 GRAND BOULEVARD | Partially Verified - | - |
| 20-03-105-003-0000 | 3911 S CALUMET AVE | Owned by City - | RM-5 | 3 GRAND BOULEVARD | Partially Verified - | - |
| 20-10-312-016-0000 | 5353 S PRAIRIE AVE | Owned by City - | RM-5 | 3 WASHINGTON PARK | Partially Verified - | _ |
| 20-09-212-061-0000 | 4861 S PRINCETON AVE | Owned by City - | RS-3 | 3 FULLER PARK | Unverified - | _ |
| | | | | | | |
| 20-16-204-022-0000 | 5633 S WENTWORTH AVE | Owned by City - | B3-1 | 3 ENGLEWOOD | Unverified - | - |
| 20-03-222-019-0000 | 443 E 42ND PL | Owned by City - | RM-5 | 3 GRAND BOULEVARD | Partially Verified - | - |
| 20-03-315-006-0000 | 215 E 45TH ST | Owned by City - | RM-5 | 3 GRAND BOULEVARD | Partially Verified - | - |
| 20-10-200-025-0000 | 4746 S VINCENNES AVE | Owned by City - | RM-5 | 3 GRAND BOULEVARD | Unverified - | - |
| 20-10-314-014-0000 | 5400 S PRAIRIE AVE | Owned by City - | RM-5 | 3 WASHINGTON PARK | Partially Verified - | - |
| 20-10-306-028-0000 | 5231 S CALUMET AVE | Owned by City - | RM-5 | 3 WASHINGTON PARK | Partially Verified - | - |
| 20-16-206-040-0000 | 5639 S PERRY AVE | Owned by City - | RS-3 | 3 WASHINGTON PARK | Partially Verified - | _ |
| 20-04-443-020-0000 | 127 W 46TH PL | Owned by City - | M1-2 | 3 FULLER PARK | Partially Verified - | |
| | | | | | | |
| 20-10-304-047-0000 | 5236 S PRAIRIE AVE | Owned by City - | RM-5 | 3 WASHINGTON PARK | Partially Verified - | - |
| 20-04-417-003-0000 | 4435 S WELLS ST | Owned by City - | RS-3 | 3 FULLER PARK | Unverified - | - |
| 20-09-401-007-0000 | 313 W 51ST PL | Owned by City - | RS-3 | 3 FULLER PARK | Unverified - | - |
| 20-04-426-005-0000 | 209 W 45TH ST | Owned by City - | B3-1 | 3 FULLER PARK | Unverified - | - |
| 20-04-402-003-0000 | 251 W 43RD ST | Owned by City - | B3-1 | 3 FULLER PARK | Unverified - | - |
| 20-09-400-005-0000 | 315 W 51ST ST | Owned by City - | RS-3 | 3 FULLER PARK | Unverified - | _ |
| 17-34-310-101-0000 | 3648 S GILES AVE | Owned by City - | RM-5 | 3 DOUGLAS | Partially Verified - | _ |
| | | | | | | |
| 20-16-204-054-0000 | 5630 S LA SALLE ST | Owned by City - | RS-3 | 3 ENGLEWOOD | Unverified - | - |
| 20-03-418-013-0000 | 633 E 45TH ST | Owned by City - | RT-4 | 3 GRAND BOULEVARD | Partially Verified - | - |
| 20-03-418-045-0000 | 622 E 46TH ST | Owned by City - | RT-4 | 3 GRAND BOULEVARD | Partially Verified - | - |
| 20-03-418-024-0000 | 4539 S ST LAWRENCE AVE | Owned by City - | RT-4 | 3 GRAND BOULEVARD | Partially Verified - | - |
| 20-10-301-002-0000 | 5111 S WABASH AVE | Owned by City - | RT-4 | 3 WASHINGTON PARK | Partially Verified - | - |
| 20-04-222-021-0000 | 4210 S PRINCETON AVE | Owned by City - | PD 54 | 3 FULLER PARK | Partially Verified - | _ |
| 20-09-218-021-0000 | 5002 S PRINCETON AVE | Owned by City - | RS-3 | 3 FULLER PARK | Unverified - | _ |
| 20-10-316-003-0000 | 5413 S CALUMET AVE | Owned by City - | RS-3 | 3 WASHINGTON PARK | Partially Verified - | _ |
| 20-09-400-023-0000 | 5120 S PRINCETON AVE | Owned by City - | RS-3 | 3 FULLER PARK | Unverified - | |
| 20-10-117-009-0000 | 4929 S CALUMET AVE | Owned by City - | RM-5 | 3 GRAND BOULEVARD | Partially Verified - | _ |
| | | | | | | |
| 20-03-400-070-0000 | 4352 S VINCENNES AVE | Owned by City - | RM-5 | 3 GRAND BOULEVARD | Partially Verified - | - |
| | 4043 S INDIANA AVE | Owned by City - | | | | |
| 20-03-109-017-0000 | | | RM-5 | 3 GRAND BOULEVARD | Partially Verified - | - |
| 20-03-200-007-0000 | 3923 S DR MARTIN LUTHER KING JR DR | Owned by City - | RM-5 | 3 GRAND BOULEVARD | Partially Verified - | - |
| | | | | | | - |
| 20-03-200-007-0000 | 3923 S DR MARTIN LUTHER KING JR DR | Owned by City - | RM-5 | 3 GRAND BOULEVARD | Partially Verified - | - - - |
| 20-03-200-007-0000 20-09-318-041-0000 | 3923 S DR MARTIN LUTHER KING JR DR 5340 S LOWE AVE | Owned by City - Owned by City - | RM-5 RS-3 | 3 GRAND BOULEVARD 3 NEW CITY | Partially Verified - Partially Verified - | - - - - |
| 20-03-200-007-0000 20-09-318-041-0000 20-10-207-022-0000 | 3923 S DR MARTIN LUTHER KING JR DR 5340 S LOWE AVE 430 E 48TH PL | Owned by City - Owned by City - Owned by City - Owned by City - | RM-5 RS-3 RM-5 | 3 GRAND BOULEVARD 3 NEW CITY 3 GRAND BOULEVARD | Partially Verified - Partially Verified - Partially Verified - | - - - - |
| 20-03-200-007-0000 20-09-318-041-0000 20-10-207-022-0000 20-04-443-025-0000 | 3923 S DR MARTIN LUTHER KING JR DR 5340 S LOWE AVE 430 E 48TH PL 148 W SWANN ST | Owned by City - | RM-5 RS-3 RM-5 RS-3 | 3 GRAND BOULEVARD 3 NEW CITY 3 GRAND BOULEVARD 3 FULLER PARK | Partially Verified - Partially Verified - Partially Verified - Partially Verified - Unverified - | - - - - |
| 20-03-200-007-0000 20-09-318-041-0000 20-10-207-022-0000 20-04-443-025-0000 17-34-313-008-0000 | 3923 S DR MARTIN LUTHER KING JR DR 5340 S LOWE AVE 430 E 48TH PL 148 W SWANN ST 3706 S WABASH AVE | Owned by City - | RM-5 RS-3 RM-5 RS-3 RM-5 | 3 GRAND BOULEVARD 3 NEW CITY 3 GRAND BOULEVARD 3 FULLER PARK 3 DOUGLAS | Partially Verified - Partially Verified - Partially Verified - Partially Verified - Unverified - Partially Verified - | - - - - - |
| 20-03-200-007-0000 20-09-318-041-0000 20-10-207-022-0000 20-04-443-025-0000 17-34-313-008-0000 20-10-311-011-0000 | 3923 S DR MARTIN LUTHER KING JR DR 5340 S LOWE AVE 430 E 48TH PL 148 W SWANN ST 3706 S WABASH AVE 5337 S INDIANA AVE | Owned by City - | RM-5 RS-3 RM-5 RS-3 RM-5 RM-5 | 3 GRAND BOULEVARD 3 NEW CITY 3 GRAND BOULEVARD 3 FULLER PARK 3 DOUGLAS 3 WASHINGTON PARK | Partially Verified - Partially Verified - Partially Verified - Partially Verified - Unverified - Partially Verified - Partially Verified - Partially Verified - | - |
| 20-03-200-007-0000 20-09-318-041-0000 20-10-207-022-0000 20-04-443-025-0000 17-34-313-008-0000 20-10-311-011-0000 20-10-202-019-0000 20-03-409-007-0000 | 3923 S DR MARTIN LUTHER KING JR DR 5340 S LOWE AVE 430 E 48TH PL 148 W SWANN ST 3706 S WABASH AVE 5337 S INDIANA AVE 4738 S ST LAWRENCE AVE 4451 S VINCENNES AVE | Owned by City - | RM-5 RS-3 RM-5 RS-3 RM-5 RM-5 RM-5 | 3 GRAND BOULEVARD 3 NEW CITY 3 GRAND BOULEVARD 3 FULLER PARK 3 DOUGLAS 3 WASHINGTON PARK 3 GRAND BOULEVARD 3 GRAND BOULEVARD | Partially Verified - Partially Verified - Partially Verified - Partially Verified - Unverified - Partially Verified - Partially Verified - Partially Verified - Partially Verified - | - |
| 20-03-200-007-0000 20-09-318-041-0000 20-10-207-022-0000 20-04-443-025-0000 17-34-313-008-0000 20-10-311-011-0000 20-10-202-019-0000 20-03-409-007-0000 20-16-204-028-0000 | 3923 S DR MARTIN LUTHER KING JR DR 5340 S LOWE AVE 430 E 48TH PL 148 W SWANN ST 3706 S WABASH AVE 5337 S INDIANA AVE 4738 S ST LAWRENCE AVE 4451 S VINCENNES AVE 5645 S WENTWORTH AVE | Owned by City | RM-5 RS-3 RM-5 RS-3 RM-5 RM-5 RM-5 RM-5 RM-5 | 3 GRAND BOULEVARD 3 NEW CITY 3 GRAND BOULEVARD 3 FULLER PARK 3 DOUGLAS 3 WASHINGTON PARK 3 GRAND BOULEVARD 3 GRAND BOULEVARD 3 ENGLEWOOD | Partially Verified - Partially Verified - Partially Verified - Partially Verified - Unverified - Partially Verified - | - |
| 20-03-200-007-0000 20-09-318-041-0000 20-10-207-022-0000 20-04-443-025-0000 17-34-313-008-0000 20-10-311-011-0000 20-10-202-019-0000 20-03-409-007-0000 20-16-204-028-0000 20-10-305-047-0000 | 3923 S DR MARTIN LUTHER KING JR DR 5340 S LOWE AVE 430 E 48TH PL 148 W SWANN ST 3706 S WABASH AVE 5337 S INDIANA AVE 4738 S ST LAWRENCE AVE 4451 S VINCENNES AVE 5645 S WENTWORTH AVE 5246 S CALUMET AVE | Owned by City - | RM-5 RS-3 RM-5 RS-3 RM-5 RM-5 RM-5 RM-5 RM-5 B3-1 RM-5 | 3 GRAND BOULEVARD 3 NEW CITY 3 GRAND BOULEVARD 3 FULLER PARK 3 DOUGLAS 3 WASHINGTON PARK 3 GRAND BOULEVARD 3 GRAND BOULEVARD 3 ENGLEWOOD 3 WASHINGTON PARK | Partially Verified - | - |
| 20-03-200-007-0000 20-09-318-041-0000 20-10-207-022-0000 20-04-443-025-0000 17-34-313-008-0000 20-10-311-011-0000 20-10-202-019-0000 20-03-409-007-0000 20-16-204-028-0000 20-10-305-047-0000 17-33-415-008-0000 | 3923 S DR MARTIN LUTHER KING JR DR 5340 S LOWE AVE 430 E 48TH PL 148 W SWANN ST 3706 S WABASH AVE 5337 S INDIANA AVE 4738 S ST LAWRENCE AVE 4451 S VINCENNES AVE 5645 S WENTWORTH AVE 5246 S CALUMET AVE 3723 S LA SALLE ST | Owned by City - | RM-5 RS-3 RM-5 RS-3 RM-5 RM-5 RM-5 RM-5 RM-5 B3-1 RM-5 RT-4 | 3 GRAND BOULEVARD 3 NEW CITY 3 GRAND BOULEVARD 3 FULLER PARK 3 DOUGLAS 3 WASHINGTON PARK 3 GRAND BOULEVARD 3 GRAND BOULEVARD 3 ENGLEWOOD 3 WASHINGTON PARK 3 ARMOUR SQUARE | Partially Verified - Partially Verified - Partially Verified - Partially Verified - Unverified - Partially Verified - Unverified - Unverified - | - |
| 20-03-200-007-0000 20-09-318-041-0000 20-10-207-022-0000 20-04-443-025-0000 17-34-313-008-0000 20-10-311-011-0000 20-10-202-019-0000 20-03-409-007-0000 20-10-305-047-0000 20-10-305-047-0000 17-33-415-008-0000 20-09-414-032-0000 | 3923 S DR MARTIN LUTHER KING JR DR 5340 S LOWE AVE 430 E 48TH PL 148 W SWANN ST 3706 S WABASH AVE 5337 S INDIANA AVE 4738 S ST LAWEENCE AVE 4451 S VINCENNES AVE 5645 S WENTWORTH AVE 5246 S CALUMET AVE 3723 S LA SALLE ST 5404 S SHIELDS AVE | Owned by City | RM-5 RS-3 RM-5 RS-3 RM-5 RM-5 RM-5 RM-5 RM-5 RM-5 RM-5 RM-5 | 3 GRAND BOULEVARD 3 NEW CITY 3 GRAND BOULEVARD 3 FULLER PARK 3 DOUGLAS 3 WASHINGTON PARK 3 GRAND BOULEVARD 3 GRAND BOULEVARD 3 ENGLEWOOD 3 WASHINGTON PARK 3 ARMOUR SQUARE 3 FULLER PARK | Partially Verified - Partially Verified - Partially Verified - Partially Verified - Unverified - Partially Verified - Unverified - Partially Verified - Partially Verified - | - |
| 20-03-200-007-0000 20-09-318-041-0000 20-10-207-022-0000 20-04-443-025-0000 17-34-313-008-0000 20-10-311-011-0000 20-10-202-019-0000 20-03-409-007-0000 20-10-305-047-0000 17-33-415-008-0000 17-33-415-008-0000 20-09-414-032-0000 20-03-414-030-0000 | 3923 S DR MARTIN LUTHER KING JR DR 5340 S LOWE AVE 430 E 48TH PL 148 W SWANN ST 3706 S WABASH AVE 5337 S INDIANA AVE 4738 S ST LAWRENCE AVE 4451 S VINCENNES AVE 5645 S WENTWORTH AVE 5246 S CALUMET AVE 3723 S LA SALLE ST 5404 S SHIELDS AVE | Owned by City | RM-5 RS-3 RM-5 RS-3 RM-5 RM-5 RM-5 RM-5 B3-1 RM-5 RT-4 RS-3 RM-5 | 3 GRAND BOULEVARD 3 NEW CITY 3 GRAND BOULEVARD 3 FULLER PARK 3 DOUGLAS 3 WASHINGTON PARK 3 GRAND BOULEVARD 3 GRAND BOULEVARD 3 ENGLEWOOD 3 WASHINGTON PARK 3 ARMOUR SQUARE 3 FULLER PARK 3 GRAND BOULEVARD | Partially Verified - Partially Verified - Partially Verified - Partially Verified - Unverified - Partially Verified - | - |
| 20-03-200-007-0000 20-09-318-041-0000 20-10-207-022-0000 20-04-443-025-0000 17-34-313-008-0000 20-10-311-011-0000 20-10-202-019-0000 20-03-409-007-0000 20-10-305-047-0000 20-10-305-047-0000 17-33-415-008-0000 20-09-414-032-0000 | 3923 S DR MARTIN LUTHER KING JR DR 5340 S LOWE AVE 430 E 48TH PL 148 W SWANN ST 3706 S WABASH AVE 5337 S INDIANA AVE 4738 S ST LAWEENCE AVE 4451 S VINCENNES AVE 5645 S WENTWORTH AVE 5246 S CALUMET AVE 3723 S LA SALLE ST 5404 S SHIELDS AVE | Owned by City | RM-5 RS-3 RM-5 RS-3 RM-5 RM-5 RM-5 RM-5 RM-5 RM-5 RM-5 RM-5 | 3 GRAND BOULEVARD 3 NEW CITY 3 GRAND BOULEVARD 3 FULLER PARK 3 DOUGLAS 3 WASHINGTON PARK 3 GRAND BOULEVARD 3 GRAND BOULEVARD 3 ENGLEWOOD 3 WASHINGTON PARK 3 ARMOUR SQUARE 3 FULLER PARK | Partially Verified - Partially Verified - Partially Verified - Partially Verified - Unverified - Partially Verified - Unverified - Partially Verified - Partially Verified - | |
| 20-03-200-007-0000 20-09-318-041-0000 20-10-207-022-0000 20-04-443-025-0000 17-34-313-008-0000 20-10-311-011-0000 20-10-202-019-0000 20-03-409-007-0000 20-10-305-047-0000 17-33-415-008-0000 17-33-415-008-0000 20-09-414-032-0000 20-03-414-030-0000 | 3923 S DR MARTIN LUTHER KING JR DR 5340 S LOWE AVE 430 E 48TH PL 148 W SWANN ST 3706 S WABASH AVE 5337 S INDIANA AVE 4738 S ST LAWRENCE AVE 4451 S VINCENNES AVE 5645 S WENTWORTH AVE 5246 S CALUMET AVE 3723 S LA SALLE ST 5404 S SHIELDS AVE | Owned by City | RM-5 RS-3 RM-5 RS-3 RM-5 RM-5 RM-5 RM-5 B3-1 RM-5 RT-4 RS-3 RM-5 | 3 GRAND BOULEVARD 3 NEW CITY 3 GRAND BOULEVARD 3 FULLER PARK 3 DOUGLAS 3 WASHINGTON PARK 3 GRAND BOULEVARD 3 GRAND BOULEVARD 3 ENGLEWOOD 3 WASHINGTON PARK 3 ARMOUR SQUARE 3 FULLER PARK 3 GRAND BOULEVARD | Partially Verified - Partially Verified - Partially Verified - Partially Verified - Unverified - Partially Verified - | |
| 20-03-200-007-0000 20-09-318-041-0000 20-10-207-022-0000 20-04-443-025-0000 17-34-313-008-0000 20-10-311-011-0000 20-10-202-019-0000 20-10-305-047-0000 20-10-305-047-0000 17-33-415-008-0000 20-03-414-032-0000 20-03-414-032-0000 20-03-414-030-0000 20-10-108-014-00000 20-03-203-027-0000 | 3923 S DR MARTIN LUTHER KING JR DR 5340 S LOWE AVE 430 E 48TH PL 148 W SWANN ST 3706 S WABASH AVE 5337 S INDIANA AVE 4738 S ST LAWEENCE AVE 4451 S VINCENNES AVE 5645 S WENTWORTH AVE 5246 S CALUMET AVE 3723 S LA SALLE ST 5404 S SHIELDS AVE 4510 S VINCENNES AVE 4510 S VINCENNES AVE 4510 S VINCENNES AVE 4510 S VINCENNES AVE 4511 S LA SALLE ST 5404 S SHIELDS AVE 4516 S INDIANA AVE 521 E OAKWOOD BLVD | Owned by City | RM-5 RS-3 RM-5 RS-3 RM-5 RM-5 RM-5 RM-5 RM-5 RM-5 RT-4 RS-3 RM-5 RM-5 RM-5 | 3 GRAND BOULEVARD 3 NEW CITY 3 FULLER PARK 3 DOUGLAS 3 WASHINGTON PARK 3 GRAND BOULEVARD 3 GRAND BOULEVARD 3 GRAND BOULEVARD 3 WASHINGTON PARK 4 ARMOUR SQUARE 5 FULLER PARK 5 GRAND BOULEVARD 6 GRAND BOULEVARD 7 GRAND BOULEVARD | Partially Verified - Partially Verified - Partially Verified - Partially Verified - Unverified - Partially Verified - | |
| 20-03-200-007-0000 20-09-318-041-0000 20-10-207-022-0000 20-04-443-025-0000 17-34-313-008-0000 20-10-311-011-0000 20-10-202-019-0000 20-03-409-007-0000 20-10-305-047-0000 17-33-415-008-0000 20-09-414-032-0000 20-10-108-014-0000 20-10-108-014-0000 20-10-108-014-0000 20-10-305-027-0000 | 3923 S DR MARTIN LUTHER KING JR DR 5340 S LOWE AVE 430 E 48TH PL 148 W SWANN ST 3706 S WABASH AVE 5337 S INDIANA AVE 4738 S ST LAWRENCE AVE 4451 S VINCENNES AVE 5645 S WENTWORTH AVE 5246 S CALUMET AVE 3723 S LA SALLE ST 5404 S SHELDS AVE 4510 S VINCENNES AVE 4816 S INDIANA AVE 521 E OAKWOOD BLVD 3638 S WABASH AVE | Owned by City | RM-5 RS-3 RM-5 RS-3 RM-5 RM-5 RM-5 RM-5 RM-5 RM-5 RT-4 RS-3 RM-5 RM-5 RM-5 | 3 GRAND BOULEVARD 3 NEW CITY 3 GRAND BOULEVARD 3 FULLER PARK 3 DOUGLAS 3 WASHINGTON PARK 3 GRAND BOULEVARD 3 GRAND BOULEVARD 3 GRAND BOULEVARD 3 WASHINGTON PARK 3 ARMOUR SQUARE 3 FULLER PARK 3 GRAND BOULEVARD 3 GRAND BOULEVARD 3 GRAND BOULEVARD 3 GRAND BOULEVARD 3 DOUGLAS | Partially Verified - Unverified - Unverified - | |
| 20-03-200-007-0000 20-09-318-041-0000 20-10-207-022-0000 17-34-313-008-0000 20-10-311-011-0000 20-10-202-019-0000 20-03-409-007-0000 20-13-34-115-008-0000 20-10-305-047-0000 17-33-415-008-0000 20-03-414-032-0000 20-03-203-027-0000 21-33-203-027-0000 21-33-203-027-0000 21-33-203-027-0000 20-03-122-038-0000 | 3923 S DR MARTIN LUTHER KING JR DR 5340 S LOWE AVE 430 E 48TH PL 148 W SWANN ST 3706 S WABASH AVE 5337 S INDIANA AVE 4738 S ST LAWRENCE AVE 4451 S VINCENNES AVE 5645 S WENTWORTH AVE 5246 S CALUMET AVE 3723 S LA SALLE ST 5404 S SHIELDS AVE 4510 S VINCENNES AVE 4816 S INDIANA AVE 521 E OAKWOOD BLVD 3638 S WABASH AVE 4232 S CALUMET AVE | Owned by City | RM-5 RS-3 RM-5 RS-3 RM-5 RM-5 RM-5 B3-1 RM-5 RT-4 RS-3 RM-5 RM-5 RM-5 | 3 GRAND BOULEVARD 3 NEW CITY 3 GRAND BOULEVARD 3 FULLER PARK 3 DOUGLAS 3 WASHINGTON PARK 3 GRAND BOULEVARD 3 GRAND BOULEVARD 3 ENGLEWOOD 3 WASHINGTON PARK 3 ARMOUR SQUARE 3 FULLER PARK 3 GRAND BOULEVARD 3 DOUGLAS 3 OGRAND BOULEVARD 3 GRAND BOULEVARD 3 GRAND BOULEVARD 3 GRAND BOULEVARD | Partially Verified - | |
| 20-03-200-007-0000 20-09-318-041-0000 20-10-207-022-0000 20-04-443-025-0000 17-34-313-008-0000 20-10-311-011-0000 20-10-202-019-0000 20-03-409-007-0000 20-10-305-047-0000 17-33-415-008-0000 20-03-414-032-0000 20-03-414-032-0000 20-03-414-030-0000 20-03-414-030-0000 20-03-203-027-0000 17-34-306-026-0000 20-03-218-016-0000 20-03-218-016-0000 20-03-418-016-0000 | 3923 S DR MARTIN LUTHER KING JR DR 5340 S LOWE AVE 430 E 48TH PL 148 W SWANN ST 3706 S WABASH AVE 5337 S INDIANA AVE 4738 S ST LAWRENCE AVE 4451 S VINCENNES AVE 5645 S WENTWORTH AVE 5246 S CALLIMET AVE 3723 S LA SALLE ST 5404 S SHIELDS AVE 4510 S VINCENNES AVE 4510 S VINCENNES AVE 4510 S VINCENNES AVE 4510 S VINCENNES AVE 4510 S WINCENNES AVE 4525 S WABASH AVE 4222 S CALLIMET AVE 635 E 45TH ST | Owned by City | RM-5 RS-3 RM-5 RS-3 RM-5 RM-5 RM-5 RM-5 RM-5 RM-5 RM-5 RM-5 | 3 GRAND BOULEVARD 3 NEW CITY 3 GRAND BOULEVARD 3 FULLER PARK 3 DOUGLAS 3 WASHINGTON PARK 3 GRAND BOULEVARD 3 GRAND BOULEVARD 3 ENGLEWOOD 3 WASHINGTON PARK 4 ARMOUR SQUARE 5 FULLER PARK 5 GRAND BOULEVARD 6 GRAND BOULEVARD 7 GRAND BOULEVARD | Partially Verified - | |
| 20-03-200-007-0000 20-09-318-041-0000 20-10-207-022-0000 20-04-443-025-0000 17-34-313-008-0000 20-10-311-011-0000 20-10-202-019-0000 20-03-409-007-0000 20-10-305-047-0000 17-33-415-008-0000 20-03-414-030-0000 20-10-108-014-0000 20-10-305-047-0000 17-34-306-0000 20-10-305-047-0000 20-03-212-038-0000 20-03-212-038-0000 20-03-3122-038-0000 20-03-3122-038-0000 20-03-302-040-0000 | 3923 S DR MARTIN LUTHER KING JR DR 5340 S LOWE AVE 430 E 48TH PL 148 W SWANN ST 3706 S WABASH AVE 5337 S INDIANA AVE 4738 S ST LAWRENCE AVE 4451 S VINCENNES AVE 5645 S WENTWORTH AVE 5246 S CALUMET AVE 3723 S LA SALLE ST 5404 S SHELDS AVE 4510 S VINCENNES AVE 4816 S INDIANA AVE 521 E OAKWOOD BLVD 3638 S WABASH AVE 4232 S CALUMET AVE 635 E 45TH ST 5134 S LOWE AVE | Owned by City | RM-5 RS-3 RM-5 RS-3 RM-5 RM-5 RM-5 RM-5 RM-5 RT-4 RS-3 RM-5 RM-5 RM-5 RM-5 RM-5 | 3 GRAND BOULEVARD 3 NEW CITY 3 GRAND BOULEVARD 3 FULLER PARK 3 DOUGLAS 3 WASHINGTON PARK 3 GRAND BOULEVARD 3 GRAND BOULEVARD 3 GRAND BOULEVARD 3 WASHINGTON PARK 3 ARMOUR SQUARE 3 FULLER PARK 3 GRAND BOULEVARD 3 GRAND BOULEVARD 3 GRAND BOULEVARD 3 GRAND BOULEVARD 3 DOUGLAS 3 GRAND BOULEVARD 3 ROWNERS AND BOULEVARD 3 GRAND BOULEVARD 3 ROWNERS AND BOULEVARD | Partially Verified - Unverified - Unverified - | |
| 20-03-200-007-0000 20-09-318-041-0000 20-10-207-022-0000 17-34-313-008-0000 20-10-311-011-0000 20-10-202-019-0000 20-03-409-007-0000 20-13-3415-008-0000 20-13-3415-008-0000 20-13-3415-008-0000 20-03-414-032-0000 20-03-414-030-0000 20-03-203-027-0000 17-33-203-027-0000 20-03-418-018-018-018-018-018-018-018-018-018-0 | 3923 S DR MARTIN LUTHER KING JR DR 5340 S LOWE AVE 430 E 48TH PL 148 W SWANN ST 3706 S WABASH AVE 5337 S INDIANA AVE 4738 S ST LAWRENCE AVE 4451 S VINCENNES AVE 5645 S WENTWORTH AVE 5246 S CALUMET AVE 3723 S LA SALLE ST 5404 S SHIELDS AVE 4510 S VINCENNES AVE 4816 S INDIANA AVE 521 E OAKWOOD BLVD 3638 S WABASH AVE 4232 S CALUMET AVE 4323 S CALUMET AVE 534 S CALUMET AVE 535 S SALLE ST 5404 S STILLE ST 5404 S STILLE ST 5404 S STILLE ST 5405 S SILLE ST 5406 S STILLE ST 5410 S ST 5 | Owned by City | RM-5 RS-3 RM-5 RS-3 RM-5 RM-5 RM-5 RM-5 RT-4 RS-3 RM-5 RM-5 RM-5 RM-5 RM-5 RM-5 | 3 GRAND BOULEVARD 3 NEW CITY 3 GRAND BOULEVARD 3 FULLER PARK 3 DOUGLAS 3 WASHINGTON PARK 3 GRAND BOULEVARD 3 GRAND BOULEVARD 3 ENGLEWOOD 3 WASHINGTON PARK 3 ARMOUR SQUARE 3 FULLER PARK 4 GRAND BOULEVARD 3 GRAND BOULEVARD | Partially Verified - Partially Verified - Partially Verified - Partially Verified - Unverified - Partially Verified - Unverified - Partially Verified - Partially Verified - Partially Verified - Partially Verified - Unverified - Unverified - Unverified - Unverified - Unverified - | |
| 20-03-200-007-0000 20-09-318-041-0000 20-10-207-022-0000 20-04-443-025-0000 17-34-313-008-0000 20-10-311-011-0000 20-10-202-019-0000 20-10-305-047-0000 20-10-305-047-0000 17-33-415-008-0000 20-03-414-032-0000 20-03-414-032-0000 20-03-218-014-0000 20-03-218-014-0000 20-03-218-014-0000 20-03-218-014-0000 20-03-218-014-0000 20-03-218-014-0000 20-03-218-014-0000 20-03-218-014-0000 20-03-218-014-0000 20-03-218-014-0000 20-03-028-0000 20-10-117-003-0000 | 3923 S DR MARTIN LUTHER KING JR DR 5340 S LOWE AVE 430 E 48TH PL 148 W SWANN ST 3706 S WABASH AVE 5337 S INDIANA AVE 4738 S ST LAWRENCE AVE 4451 S VINCENNES AVE 5645 S WENTWORTH AVE 5246 S CALUMET AVE 3723 S LA SALLE ST 5404 S SHIELDS AVE 4510 S VINCENNES AVE 4816 S INDIANA AVE 521 E OAKWOOD BLVD 3638 S WABASH AVE 4232 S CALUMET AVE 635 E 45TH ST 5134 S LOWE AVE 5542 S SHIELDS AVE | Owned by City | RM-5 RS-3 RM-5 RS-3 RM-5 RM-5 RM-5 B3-1 RM-5 RT-4 RS-3 RM-5 RM-5 RM-5 RM-5 RM-5 | 3 GRAND BOULEVARD 3 NEW CITY 3 GRAND BOULEVARD 3 FULLER PARK 3 DOUGLAS 3 WASHINGTON PARK 3 GRAND BOULEVARD 3 GRAND BOULEVARD 3 GRAND BOULEVARD 3 ENGLEWOOD 3 WASHINGTON PARK 4 ARMOUR SQUARE 5 FULLER PARK 5 GRAND BOULEVARD 6 GRAND BOULEVARD 7 GRAND BOULEVARD | Partially Verified - Unverified - Partially Verified - Unverified - Unverified - Unverified - Unverified - Unverified - Partially Verified - Partially Verified - Unverified - Partially Verified - Partially Verified - Partially Verified - Partially Verified - | |
| 20-03-200-007-0000 20-09-318-041-0000 20-10-207-022-0000 20-04-443-025-0000 17-34-313-008-0000 20-10-311-011-0000 20-10-202-019-0000 20-13-349-007-0000 20-13-3415-008-0000 20-10-305-047-0000 17-33-415-008-0000 20-03-414-030-0000 20-10-108-014-0000 20-10-312-038-0000 20-03-122-038-0000 20-03-122-038-0000 20-03-122-038-0000 20-03-121-038-0000 20-10-108-010-0000 20-10-108-010-0000 20-10-108-010-0000 20-10-108-010-0000 20-10-108-010-0000 | 3923 S DR MARTIN LUTHER KING JR DR 5340 S LOWE AVE 430 E 48TH PL 148 W SWANN ST 3706 S WABASH AVE 5337 S INDIANA AVE 4738 S ST LAWRENCE AVE 4451 S VINCENNES AVE 5645 S WENTWORTH AVE 5246 S CALUMET AVE 3723 S LA SALLE ST 5404 S SHELDS AVE 4510 S VINCENNES AVE 4816 S INDIANA AVE 521 E OAKWOOD BLVD 3638 S WABASH AVE 4232 S CALUMET AVE 5542 S SHIELDS AVE 4510 S CALUMET AVE 5542 S SHIELDS AVE 4907 S CALUMET AVE 4409 S CALUMET AVE | Owned by City | RM-5 RS-3 RM-5 RS-3 RM-5 RM-5 RM-5 RM-5 RM-5 RM-5 RM-5 RM-5 | 3 GRAND BOULEVARD 3 NEW CITY 3 FULLER PARK 3 DOUGLAS 3 WASHINGTON PARK 3 GRAND BOULEVARD 3 GRAND BOULEVARD 3 GRAND BOULEVARD 3 GRAND BOULEVARD 3 WASHINGTON PARK 3 ARMOUR SQUARE 4 FULLER PARK 3 GRAND BOULEVARD 3 REW CITY 3 ENGLEWOOD 3 GRAND BOULEVARD | Partially Verified - Unverified - Unverified - Unverified - Unverified - Partially Verified - | |
| 20-03-200-007-0000 20-09-318-041-0000 20-10-207-022-0000 20-04-443-025-0000 17-34-313-008-0000 20-10-311-011-0000 20-10-202-019-0000 20-10-305-047-0000 20-10-305-047-0000 17-33-415-008-0000 20-03-414-032-0000 20-03-414-032-0000 20-03-218-014-0000 20-03-218-014-0000 20-03-218-014-0000 20-03-218-014-0000 20-03-218-014-0000 20-03-218-014-0000 20-03-218-014-0000 20-03-218-014-0000 20-03-218-014-0000 20-03-218-014-0000 20-03-028-0000 20-10-117-003-0000 | 3923 S DR MARTIN LUTHER KING JR DR 5340 S LOWE AVE 430 E 48TH PL 148 W SWANN ST 3706 S WABASH AVE 5337 S INDIANA AVE 4738 S ST LAWRENCE AVE 4451 S VINCENNES AVE 5645 S WENTWORTH AVE 5246 S CALUMET AVE 3723 S LA SALLE ST 5404 S SHIELDS AVE 4510 S VINCENNES AVE 4816 S INDIANA AVE 521 E OAKWOOD BLVD 3638 S WABASH AVE 4232 S CALUMET AVE 635 E 45TH ST 5134 S LOWE AVE 5542 S SHIELDS AVE | Owned by City | RM-5 RS-3 RM-5 RS-3 RM-5 RM-5 RM-5 B3-1 RM-5 RT-4 RS-3 RM-5 RM-5 RM-5 RM-5 RM-5 | 3 GRAND BOULEVARD 3 NEW CITY 3 GRAND BOULEVARD 3 FULLER PARK 3 DOUGLAS 3 WASHINGTON PARK 3 GRAND BOULEVARD 3 GRAND BOULEVARD 3 GRAND BOULEVARD 3 ENGLEWOOD 3 WASHINGTON PARK 4 ARMOUR SQUARE 5 FULLER PARK 5 GRAND BOULEVARD 6 GRAND BOULEVARD 7 GRAND BOULEVARD | Partially Verified - Unverified - Partially Verified - Unverified - Unverified - Unverified - Unverified - Unverified - Partially Verified - Partially Verified - Unverified - Partially Verified - | |
| 20-03-200-007-0000 20-09-318-041-0000 20-10-207-022-0000 20-04-443-025-0000 17-34-313-008-0000 20-10-311-011-0000 20-10-202-019-0000 20-13-349-007-0000 20-13-3415-008-0000 20-10-305-047-0000 17-33-415-008-0000 20-03-414-030-0000 20-10-108-014-0000 20-10-312-038-0000 20-03-122-038-0000 20-03-122-038-0000 20-03-122-038-0000 20-03-121-038-0000 20-10-108-010-0000 20-10-108-010-0000 20-10-108-010-0000 20-10-108-010-0000 20-10-108-010-0000 | 3923 S DR MARTIN LUTHER KING JR DR 5340 S LOWE AVE 430 E 48TH PL 148 W SWANN ST 3706 S WABASH AVE 5337 S INDIANA AVE 4738 S ST LAWRENCE AVE 4451 S VINCENNES AVE 5645 S WENTWORTH AVE 5246 S CALUMET AVE 3723 S LA SALLE ST 5404 S SHELDS AVE 4510 S VINCENNES AVE 4816 S INDIANA AVE 521 E OAKWOOD BLVD 3638 S WABASH AVE 4232 S CALUMET AVE 5542 S SHIELDS AVE 4510 S CALUMET AVE 5542 S SHIELDS AVE 4907 S CALUMET AVE 4409 S CALUMET AVE | Owned by City | RM-5 RS-3 RM-5 RS-3 RM-5 RM-5 RM-5 RM-5 RM-5 RM-5 RM-5 RM-5 | 3 GRAND BOULEVARD 3 NEW CITY 3 FULLER PARK 3 DOUGLAS 3 WASHINGTON PARK 3 GRAND BOULEVARD 3 GRAND BOULEVARD 3 GRAND BOULEVARD 3 GRAND BOULEVARD 3 WASHINGTON PARK 3 ARMOUR SQUARE 4 FULLER PARK 3 GRAND BOULEVARD 3 REW CITY 3 ENGLEWOOD 3 GRAND BOULEVARD | Partially Verified - Unverified - Unverified - Unverified - Unverified - Partially Verified - | |
| 20-03-200-007-0000 20-09-318-041-0000 20-09-318-041-0000 20-04-443-025-0000 17-34-313-008-0000 20-10-311-011-0000 20-10-202-019-0000 20-10-202-019-0000 20-10-305-047-0000 20-10-305-047-0000 20-03-414-032-0000 20-03-414-032-0000 20-03-414-030-0000 20-03-418-014-0000 20-03-203-027-0000 17-34-306-026-0000 20-03-11-005-0000 20-03-311-005-0000 20-03-311-005-0000 20-03-311-005-0000 20-03-311-005-0000 20-03-311-005-0000 | 3923 S DR MARTIN LUTHER KING JR DR 5340 S LOWE AVE 430 E 48TH PL 148 W SWANN ST 3706 S WABASH AVE 5337 S INDIANA AVE 4738 S ST LAWRENCE AVE 4451 S VINCENNES AVE 5645 S WENTWORTH AVE 5246 S CALUMET AVE 3723 S LA SALLE ST 5404 S SHIELDS AVE 4510 S VINCENNES AVE 4515 S LOWE AVE 521 E OAKWOOD BLVD 3638 S WABASH AVE 4232 S CALUMET AVE 435 E 45TH ST 5134 S LOWE AVE 5542 S SHIELDS AVE 4907 S CALUMET AVE 4409 S CALUMET AVE 4505 S CALUMET AVE 4505 S CALUMET AVE 4505 S CALUMET AVE | Owned by City | RM-5 RS-3 RM-5 RS-3 RM-5 RM-5 RM-5 B3-1 RM-5 RT-4 RS-3 RM-5 RM-5 RM-5 RM-5 RM-5 RM-5 RM-5 RM-5 | 3 GRAND BOULEVARD 3 NEW CITY 3 GRAND BOULEVARD 3 FULLER PARK 3 DOUGLAS 3 WASHINGTON PARK 3 GRAND BOULEVARD 3 GRAND BOULEVARD 3 ENGLEWOOD 3 WASHINGTON PARK 3 GRAND BOULEVARD 3 FULLER PARK 3 GRAND BOULEVARD 3 FANGLEWOOD 3 GRAND BOULEVARD 3 GRAND BOULEVARD 3 FANGLEWOOD | Partially Verified - | |
| 20-03-200-007-0000 20-09-318-041-0000 20-10-207-022-0000 20-04-443-025-0000 17-34-313-008-0000 20-10-202-019-0000 20-03-409-007-0000 20-10-305-047-0000 17-33-415-008-0000 20-10-305-047-0000 17-33-415-008-0000 20-03-414-032-0000 20-10-108-014-0000 20-10-305-047-0000 17-34-306-026-0000 20-10-305-047-0000 17-34-306-026-0000 20-03-212-038-0000 20-03-213-038-0000 20-03-213-038-0000 20-03-213-038-0000 20-03-311-005-0000 20-03-311-005-0000 20-03-311-005-0000 20-03-311-005-0000 20-03-311-005-0000 20-03-311-005-0000 20-03-311-005-0000 20-03-311-005-0000 20-03-11-005-0000 20-03-11-005-0000 20-03-11-005-0000 20-03-11-005-0000 20-03-11-005-0000 20-03-11-005-0000 | 3923 S DR MARTIN LUTHER KING JR DR 5340 S LOWE AVE 430 E 48TH PL 148 W SWANN ST 3706 S WABASH AVE 5337 S INDIANA AVE 4738 S ST LAWRENCE AVE 4451 S VINCENNES AVE 5645 S WENTWORTH AVE 5246 S CALUMET AVE 3723 S LA SALLE ST 5404 S SHIELDS AVE 4510 S VINCENNES AVE 4510 S VINCENNES AVE 4816 S INDIANA AVE 521 E OAKWOOD BLVD 3638 S WABASH AVE 4232 S CALUMET AVE 5542 S SHIELDS AVE 4907 S CALUMET AVE 4907 S CALUMET AVE 4090 S CALUMET AVE 4550 S LA SALLE ST | Owned by City | RM-5 RS-3 RM-5 RS-3 RM-5 RM-5 RM-5 RM-5 RM-5 RM-5 RM-5 RM-5 | 3 GRAND BOULEVARD 3 NEW CITY 3 GRAND BOULEVARD 3 FULLER PARK 3 DOUGLAS 3 WASHINGTON PARK 3 GRAND BOULEVARD 3 GRAND BOULEVARD 3 GRAND BOULEVARD 3 WASHINGTON PARK 3 ARMOUR SQUARE 4 FULLER PARK 3 GRAND BOULEVARD 3 CRAND BOULEVARD 3 GRAND BOULEVARD 3 FULLER PARK 3 GRAND BOULEVARD 3 GRAND BOULEVARD 3 FINLER PARK 3 GRAND BOULEVARD 3 ENGLEWOOD | Partially Verified - Unverified - Unverified - Unverified - Partially Verified - Unverified - | |
| 20-03-200-007-0000 20-09-318-041-0000 20-10-207-022-0000 20-04-443-025-0000 17-34-313-008-0000 20-10-311-011-0000 20-10-202-019-0000 20-10-202-019-0000 20-10-305-047-0000 20-10-305-047-0000 20-303-414-030-0000 20-03-414-032-0000 20-03-414-032-0000 20-03-414-030-0000 20-03-203-027-0000 17-34-306-026-0000 20-03-203-027-0000 17-34-306-026-0000 20-03-118-018-0000 20-03-118-018-0000 20-03-118-018-0000 20-03-118-028-0000 20-03-118-028-0000 20-03-118-028-0000 20-03-118-028-0000 20-03-118-028-0000 20-03-118-028-0000 20-03-118-028-0000 20-03-118-028-0000 20-03-118-028-0000 20-03-118-028-0000 20-03-118-028-0000 20-03-118-028-0000 20-03-144-053-0000 | 3923 S DR MARTIN LUTHER KING JR DR 5340 S LOWE AVE 430 E 48TH PL 148 W SWANN ST 3706 S WABASH AVE 5337 S INDIANA AVE 4738 S ST LAWRENCE AVE 4451 S VINCENNES AVE 5645 S WENTWORTH AVE 5246 S CALUMET AVE 3723 S LA SALLE ST 5404 S SHIELDS AVE 4510 S VINCENNES AVE 4515 S VINCENNES AVE 4516 S INDIANA AVE 521 E OAKWOOD BLVD 3638 S WABASH AVE 4232 S CALUMET AVE 4325 S CALUMET AVE 4907 S CALUMET AVE 4907 S CALUMET AVE 4907 S CALUMET AVE 4505 S VABASH AVE 5550 S CALUMET AVE 5550 S LA SALLE ST 5426 S SHIELDS AVE | Owned by City | RM-5 RS-3 RM-5 RS-3 RM-5 RM-5 RM-5 B3-1 RM-5 RT-4 RS-3 RM-5 RM-5 RM-5 RM-5 RM-5 RM-5 RM-5 RM-5 | 3 GRAND BOULEVARD 3 NEW CITY 3 GRAND BOULEVARD 3 FULLER PARK 3 DOUGLAS 3 WASHINGTON PARK 3 GRAND BOULEVARD 3 GRAND BOULEVARD 3 ENGLEWOOD 3 WASHINGTON PARK 3 GRAND BOULEVARD 3 FULLER PARK 3 GRAND BOULEVARD 4 ENGLEWOOD 5 GRAND BOULEVARD 5 GRAND BOULEVARD 6 GRAND BOULEVARD 7 ENGLEWOOD 7 GRAND BOULEVARD 7 FULLER PARK 7 GRAND BOULEVARD 8 GRAND BOULEVARD 9 FULLER PARK 9 GRAND BOULEVARD 9 FULLER PARK 9 GRAND BOULEVARD 9 FULLER PARK | Partially Verified - | |
| 20-03-200-007-0000 20-09-318-041-0000 20-10-207-022-0000 20-04-443-025-0000 17-34-313-008-0000 20-10-311-011-0000 20-10-202-019-0000 20-13-409-007-0000 20-13-409-007-0000 20-13-305-047-0000 17-33-415-008-0000 20-03-414-032-0000 20-03-218-014-0000 20-03-203-207-0000 17-34-306-026-0000 20-03-218-014-0000 20-03-203-207-0000 20-03-218-014-0000 20-03-218-014-0000 20-03-218-014-0000 20-03-218-014-0000 20-03-218-014-0000 20-03-218-014-0000 20-03-218-014-0000 20-03-218-014-0000 20-03-218-014-0000 20-03-218-028-0000 20-03-218-028-0000 20-03-218-028-0000 20-03-218-028-0000 20-03-218-028-0000 20-03-218-028-0000 20-03-218-028-0000 20-03-218-028-0000 20-03-218-028-0000 20-03-218-028-0000 20-03-218-028-0000 20-03-218-028-0000 20-03-218-028-0000 20-03-218-028-0000 20-03-218-028-0000 20-03-218-028-0000 20-03-218-028-0000 20-03-218-028-0000 20-03-218-028-0000 | 3923 S DR MARTIN LUTHER KING JR DR 5340 S LOWE AVE 430 E 48TH PL 148 W SWANN ST 3706 S WABASH AVE 5337 S INDIANA AVE 4738 S ST LAWRENCE AVE 4451 S VINCENNES AVE 5645 S WENTWORTH AVE 5246 S CALUMET AVE 3723 S LA SALLE ST 5404 S SHELDS AVE 4510 S VINCENNES AVE 4816 S INDIANA AVE 521 E OAKWOOD BLVD 3638 S WABASH AVE 4232 S CALUMET AVE 4323 S CALUMET AVE 4331 S SHELDS AVE 4409 S CALUMET AVE 4507 S CALUMET AVE 4507 S CALUMET AVE 5407 S CALUMET AVE 5407 S CALUMET AVE 5408 S SHELDS AVE 5508 S AUTH ST 5508 S CALUMET AVE 5509 S CALUMET AVE 5509 S CALUMET AVE 5509 S S LA SALLE ST 5424 S SHELDS AVE | Owned by City | RM-5 RS-3 RM-5 RS-3 RM-5 RM-5 RM-5 RM-5 RM-5 RM-5 RM-5 RM-5 | 3 GRAND BOULEVARD 3 NEW CITY 3 GRAND BOULEVARD 3 FULLER PARK 3 DOUGLAS 3 WASHINGTON PARK 3 GRAND BOULEVARD 3 FULLER PARK 3 GRAND BOULEVARD 3 FULLER PARK 4 FULLER PARK 4 FULLER PARK 5 FULLER PARK 5 FULLER PARK | Partially Verified - Unverified - Unverified - Unverified - Partially Verified - | |
| 20-03-200-007-0000 20-09-318-041-0000 20-10-207-022-0000 20-04-443-025-0000 17-34-313-008-0000 20-10-202-019-0000 20-03-409-007-0000 20-10-305-047-0000 17-33-415-008-0000 20-10-305-047-0000 17-33-415-008-0000 20-03-414-032-0000 20-10-108-014-0000 20-10-305-047-0000 17-34-306-026-0000 20-10-305-047-0000 17-34-306-026-0000 20-03-212-038-0000 20-03-212-038-0000 20-03-213-0000 20-03-213-0000 20-03-213-0000 20-03-213-0000 20-03-311-005-0000 20-03-311-005-0000 20-03-311-005-0000 20-03-414-053-0000 20-03-414-053-0000 20-09-414-053-0000 20-09-414-053-0000 20-09-414-053-0000 20-09-414-053-0000 20-09-414-063-0000 20-09-414-063-0000 | 3923 S DR MARTIN LUTHER KING JR DR 5340 S LOWE AVE 430 E 48TH PL 148 W SWANN ST 3706 S WABASH AVE 5337 S INDIANA AVE 4738 S ST LAWRENCE AVE 4451 S VINCENNES AVE 5645 S WENTWORTH AVE 5246 S CALUMET AVE 3723 S LA SALLE ST 5404 S SHIELDS AVE 4510 S VINCENNES AVE 4510 S VINCENNES AVE 4510 S VINCENNES AVE 4316 S INDIANA AVE 521 E OAKWOOD BLVD 3638 S WABASH AVE 4232 S CALUMET AVE 535 S 45TH ST 5134 S LOWE AVE 4907 S CALUMET AVE 4907 S CALUMET AVE 4409 S CALUMET AVE 4550 S LA SALLE ST 5426 S SHIELDS AVE 4509 S CAS SHIELDS AVE 4509 S CAS SHIELDS AVE 4509 S CAS SHIELDS AVE 550 S LA SALLE ST 5426 S SHIELDS AVE 5500 S LA SALLE ST 5426 S SHIELDS AVE 5500 S LA SALLE ST 5426 S SHIELDS AVE | Owned by City | RM-5 RS-3 RM-5 RS-3 RM-5 RM-5 RM-5 RM-5 RM-5 RM-5 RM-5 RM-5 | 3 GRAND BOULEVARD 3 NEW CITY 3 GRAND BOULEVARD 3 FULLER PARK 3 DOUGLAS 3 WASHINGTON PARK 3 GRAND BOULEVARD 3 GRAND BOULEVARD 3 GRAND BOULEVARD 3 WASHINGTON PARK 3 ARMOUR SQUARE 3 GRAND BOULEVARD 3 FULLER PARK 3 GRAND BOULEVARD 3 FULLER PARK 3 GRAND BOULEVARD 4 FULLER PARK 5 FULLER PARK 5 GRAND BOULEVARD | Partially Verified - Partially | |
| 20-03-200-007-0000 20-09-318-041-0000 20-10-207-022-0000 20-04-443-025-0000 17-34-313-008-0000 20-10-311-011-0000 20-10-202-019-0000 20-10-305-047-0000 20-10-305-047-0000 20-303-414-032-0000 20-33-414-032-0000 20-33-414-032-0000 20-33-414-032-0000 20-33-414-032-0000 20-33-414-032-0000 20-33-414-030-0000 20-33-13-0000 20-33-13-0000 20-33-13-0000 20-33-13-0000 20-33-13-0000 20-33-13-0000 20-33-13-0000 20-33-13-0000 20-33-13-0000 20-33-13-0000 20-33-13-0000 20-33-13-0000 20-33-13-0000 20-33-13-0000 20-33-13-0000 20-33-13-0000 20-33-13-0000 20-33-13-0000 20-33-13-0000 20-33-13-0000 20-33-13-0000 20-33-13-0000 20-33-13-0000 20-33-13-0000 20-33-13-0000 20-33-13-0000 | 3923 S DR MARTIN LUTHER KING JR DR 5340 S LOWE AVE 430 E 48TH PL 148 W SWANN ST 3706 S WABASH AVE 5337 S INDIANA AVE 4738 S ST LAWEENCE AVE 4451 S VINCENNES AVE 5645 S WENTWORTH AVE 5246 S CALUMET AVE 3723 S LA SALLE ST 5404 S SHIELDS AVE 4510 S VINCENNES AVE 4516 IS INDIANA AVE 521 E OAKWOOD BLVD 3638 S WABASH AVE 4223 S CALUMET AVE 4325 S CALUMET AVE 4097 S CALUMET AVE 4409 S CALUMET AVE 4409 S CALUMET AVE 4505 S W ABASH AVE 5500 S LA SALLE ST 5426 S SHIELDS AVE 5300 S PRINCETON AVE 5300 S PRINCETON AVE 4001 S CALUMET AVE | Owned by City | RM-5 RS-3 RM-5 RS-3 RM-5 RM-5 RM-5 B3-1 RM-5 RM-5 RM-5 RM-5 RM-5 RM-5 RM-5 RM-5 | 3 GRAND BOULEVARD 3 NEW CITY 3 GRAND BOULEVARD 3 FULLER PARK 3 DOUGLAS 3 WASHINGTON PARK 3 GRAND BOULEVARD 3 GRAND BOULEVARD 3 GRAND BOULEVARD 3 WASHINGTON PARK 4 ARMOUR SQUARE 4 FULLER PARK 5 GRAND BOULEVARD 5 GRAND BOULEVARD 6 GRAND BOULEVARD 7 FULLER PARK 7 GRAND BOULEVARD 7 FULLER PARK 7 FULLER PARK 7 GRAND BOULEVARD | Partially Verified - | |
| 20-03-200-007-0000 20-09-318-041-0000 20-10-207-022-0000 20-04-443-025-0000 17-34-313-008-0000 20-10-202-019-0000 20-03-409-007-0000 20-10-305-047-0000 17-33-415-008-0000 20-10-305-047-0000 17-33-415-008-0000 20-03-414-032-0000 20-10-108-014-0000 20-10-305-047-0000 17-34-306-026-0000 20-10-305-047-0000 17-34-306-026-0000 20-03-212-038-0000 20-03-212-038-0000 20-03-213-0000 20-03-213-0000 20-03-213-0000 20-03-213-0000 20-03-311-005-0000 20-03-311-005-0000 20-03-311-005-0000 20-03-414-053-0000 20-03-414-053-0000 20-09-414-053-0000 20-09-414-053-0000 20-09-414-053-0000 20-09-414-053-0000 20-09-414-063-0000 20-09-414-063-0000 | 3923 S DR MARTIN LUTHER KING JR DR 5340 S LOWE AVE 430 E 48TH PL 148 W SWANN ST 3706 S WABASH AVE 5337 S INDIANA AVE 4738 S ST LAWRENCE AVE 4451 S VINCENNES AVE 5645 S WENTWORTH AVE 5246 S CALUMET AVE 3723 S LA SALLE ST 5404 S SHIELDS AVE 4510 S VINCENNES AVE 4510 S VINCENNES AVE 4510 S VINCENNES AVE 4316 S INDIANA AVE 521 E OAKWOOD BLVD 3638 S WABASH AVE 4232 S CALUMET AVE 535 S 45TH ST 5134 S LOWE AVE 5407 S CALUMET AVE 4409 S CALUMET AVE 4550 S LA SALLE ST 5426 S SHIELDS AVE 4509 S CALUMET AVE 4550 S LA SALLE ST 5426 S SHIELDS AVE 5505 S LA SALLE ST 5426 S SHIELDS AVE 5500 S LA SALLE ST 5426 S SHIELDS AVE 5500 S LA SALLE ST 5426 S SHIELDS AVE | Owned by City | RM-5 RS-3 RM-5 RS-3 RM-5 RM-5 RM-5 RM-5 RM-5 RM-5 RM-5 RM-5 | 3 GRAND BOULEVARD 3 NEW CITY 3 GRAND BOULEVARD 3 FULLER PARK 3 DOUGLAS 3 WASHINGTON PARK 3 GRAND BOULEVARD 3 GRAND BOULEVARD 3 GRAND BOULEVARD 3 WASHINGTON PARK 3 ARMOUR SQUARE 3 GRAND BOULEVARD 3 FULLER PARK 3 GRAND BOULEVARD 3 FULLER PARK 3 GRAND BOULEVARD 4 FULLER PARK 5 FULLER PARK 5 GRAND BOULEVARD | Partially Verified - Partially | |
| 20-03-200-007-0000 20-09-318-041-0000 20-10-207-022-0000 20-04-443-025-0000 17-34-313-008-0000 20-10-311-011-0000 20-10-202-019-0000 20-10-305-047-0000 20-10-305-047-0000 20-303-414-032-0000 20-33-414-032-0000 20-33-414-032-0000 20-33-414-032-0000 20-33-414-032-0000 20-33-414-032-0000 20-33-414-030-0000 20-33-13-0000 20-33-13-0000 20-33-13-0000 20-33-13-0000 20-33-13-0000 20-33-13-0000 20-33-13-0000 20-33-13-0000 20-33-13-0000 20-33-13-0000 20-33-13-0000 20-33-13-0000 20-33-13-0000 20-33-13-0000 20-33-13-0000 20-33-13-0000 20-33-13-0000 20-33-13-0000 20-33-13-0000 20-33-13-0000 20-33-13-0000 20-33-13-0000 20-33-13-0000 20-33-13-0000 20-33-13-0000 20-33-13-0000 | 3923 S DR MARTIN LUTHER KING JR DR 5340 S LOWE AVE 430 E 48TH PL 148 W SWANN ST 3706 S WABASH AVE 5337 S INDIANA AVE 4738 S ST LAWEENCE AVE 4451 S VINCENNES AVE 5645 S WENTWORTH AVE 5246 S CALUMET AVE 3723 S LA SALLE ST 5404 S SHIELDS AVE 4510 S VINCENNES AVE 4516 IS INDIANA AVE 521 E OAKWOOD BLVD 3638 S WABASH AVE 4223 S CALUMET AVE 4325 S CALUMET AVE 4097 S CALUMET AVE 4409 S CALUMET AVE 4409 S CALUMET AVE 4505 S W ABASH AVE 5500 S LA SALLE ST 5426 S SHIELDS AVE 5300 S PRINCETON AVE 5300 S PRINCETON AVE 4001 S CALUMET AVE | Owned by City | RM-5 RS-3 RM-5 RS-3 RM-5 RM-5 RM-5 B3-1 RM-5 RM-5 RM-5 RM-5 RM-5 RM-5 RM-5 RM-5 | 3 GRAND BOULEVARD 3 NEW CITY 3 GRAND BOULEVARD 3 FULLER PARK 3 DOUGLAS 3 WASHINGTON PARK 3 GRAND BOULEVARD 3 GRAND BOULEVARD 3 GRAND BOULEVARD 3 WASHINGTON PARK 4 ARMOUR SQUARE 4 FULLER PARK 5 GRAND BOULEVARD 5 GRAND BOULEVARD 6 GRAND BOULEVARD 7 FULLER PARK 7 GRAND BOULEVARD 7 FULLER PARK 7 FULLER PARK 7 GRAND BOULEVARD | Partially Verified - | |
| 20-03-200-007-0000 20-09-318-041-0000 20-10-207-022-0000 20-04-443-025-0000 17-34-313-008-0000 20-10-310-11-011-0000 20-10-202-019-0000 20-03-409-007-0000 20-10-305-047-0000 17-33-415-008-0000 20-03-414-032-0000 20-03-414-032-0000 20-03-210-03-203-020-0000 17-34-306-026-0000 20-03-212-038-0000 20-03-212-038-0000 20-03-213-038-0000 20-03-213-038-0000 20-03-213-038-0000 20-03-213-038-0000 20-03-213-038-0000 20-03-213-038-0000 20-03-311-038-0000 20-03-311-038-0000 20-03-311-038-0000 20-03-311-038-0000 20-03-311-038-0000 20-03-311-038-0000 20-03-311-038-0000 20-03-311-038-0000 20-03-318-038-0000 20-03-318-038-0000 20-03-318-038-0000 20-03-318-038-0000 20-03-318-038-0000 20-03-318-038-0000 20-03-318-038-0000 20-03-318-038-0000 20-03-318-038-0000 20-03-318-038-00000 20-03-318-06-029-0000 20-03-318-06-029-0000 20-03-318-08-029-0000 20-03-318-08-00000 20-03-31-06-029-00000 20-03-31-06-029-0000 20-03-31-06-029-00000 20-03-31-06-029-00000 20-03-31-06-029-00000 20-03-31-06-029-00000 20-03-31-06-029-00000 20-03-31-06-029-00000 20-03-31-06-029-00000 20-03-31-06-029-00000 20-03-31-06-029-00000 20-03-31-06-029-00000 20-03-31-06-029-00000 20-03-31-06-029-00000 20-03-31-06-029-00000 20-03-31-06-029-00000 20-03-31-06-029-00000 20-03-31-06-029-00000 20-03-31-06-029-00000 | 3923 S DR MARTIN LUTHER KING JR DR 5340 S LOWE AVE 430 E 48TH PL 148 W SWANN ST 3706 S WABASH AVE 5337 S INDIANA AVE 4738 S ST LAWRENCE AVE 4451 S VINCENNES AVE 5645 S WENTWORTH AVE 5246 S CALUMET AVE 3723 S LA SALLE ST 5404 S SHIELDS AVE 4510 S VINCENNES AVE 4510 S VINCENNES AVE 4510 S VINCENNES AVE 4510 S VINCENNES AVE 4816 S INDIANA AVE 521 E OAKWOOD BLVD 3638 S WABASH AVE 4232 S CALUMET AVE 535 S SHIELDS AVE 4097 S CALUMET AVE 5542 S SHIELDS AVE 4409 S CALUMET AVE 5554 S SHIELDS AVE 4409 S CALUMET AVE 5550 S LA SALLE ST 5426 S SHIELDS AVE 5500 S PRINCETON AVE 4201 S CALUMET AVE 4355 W ATH ST 5426 S WHENDS AVE 5426 S WABASH AVE 4465 WABASH AVE 4261 S CALUMET AVE 4368 S CHAMPLAN AVE 4488 S CHAMPLAN AVE 4488 S CHAMPLAN AVE 4484 S S AWAPLAN AVE 4484 S CHAMPLAN AVE 4487 S STATE ST | Owned by City | RM-5 RS-3 RM-5 RS-3 RM-5 RM-5 RM-5 RM-5 RM-5 RM-5 RM-5 RM-5 | 3 GRAND BOULEVARD 3 NEW CITY 3 FULLER PARK 3 DOUGLAS 3 WASHINGTON PARK 3 GRAND BOULEVARD | Partially Verified - Partially | |
| 20-03-200-007-0000 20-09-318-041-0000 20-10-207-022-0000 20-04-443-025-0000 17-34-313-008-0000 20-10-311-011-0000 20-10-202-019-0000 20-10-305-047-0000 20-10-305-047-0000 20-33-414-032-0000 20-33-414-032-0000 20-33-414-032-0000 20-33-414-032-0000 20-33-414-032-0000 20-33-414-030-0000 20-33-414-030-0000 20-33-311-005-0000 20-33-31-005-0000 20-33-311-005-0000 20-33-311-005-0000 20-33-311-005-0000 20-03-118-028-0000 20-03-118-028-0000 20-03-118-028-0000 20-03-118-028-0000 20-03-118-03-0000 20-03-118-03-0000 20-03-118-03-0000 20-03-118-03-0000 20-03-118-03-0000 20-03-118-03-0000 20-03-118-03-0000 20-03-118-03-0000 20-03-118-03-0000 20-03-118-03-0000 20-03-118-03-0000 20-03-118-03-0000 20-03-118-03-0000 20-03-118-03-0000 20-03-118-03-0000 20-03-118-03-0000 20-03-118-03-0000 20-03-118-03-0000 20-03-118-04-05-0000 20-03-118-04-05-0000 20-03-118-04-05-0000 20-03-118-04-05-0000 20-03-118-04-0000 20-03-118-04-0000 | 3923 S DR MARTIN LUTHER KING JR DR 5340 S LOWE AVE 430 E 48TH PL 148 W SWANN ST 3706 S WABASH AVE 5337 S INDIANA AVE 4738 S ST LAWRENCE AVE 4451 S VINCENNES AVE 5645 S WENTWORTH AVE 5246 S CALUMET AVE 3723 S LA SALLE ST 5404 S SHIELDS AVE 4510 S VINCENNES AVE 4516 IS INDIANA AVE 521 E OAKWOOD BLVD 3638 S WABASH AVE 4232 S CALUMET AVE 4325 S CALUMET AVE 409 S CALUMET AVE 5505 S LA SALLE ST 5426 S SHIELDS AVE 5300 S PRINCETON AVE 4201 S CALUMET AVE 4308 S WABASH AVE 5300 S PRINCETON AVE 4201 S CALUMET AVE 4368 S WABASH AVE | Owned by City | RM-5 RS-3 RM-5 RS-3 RM-5 RM-5 RM-5 RM-5 RM-5 RM-5 RM-5 RM-5 | 3 GRAND BOULEVARD 3 NEW CITY 3 GRAND BOULEVARD 3 FULLER PARK 3 DOUGLAS 3 WASHINGTON PARK 3 GRAND BOULEVARD 3 GRAND BOULEVARD 3 GRAND BOULEVARD 3 ENGLEWOOD 3 WASHINGTON PARK 3 GRAND BOULEVARD 4 GRAND BOULEVARD 5 FULLER PARK 5 GRAND BOULEVARD 5 FULLER PARK 5 GRAND BOULEVARD 6 FULLER PARK 7 FULLER PARK 7 GRAND BOULEVARD | Partially Verified - | |
| 20-03-200-007-0000 20-09-318-041-0000 20-10-207-022-0000 20-04-443-025-0000 17-34-313-008-0000 20-10-310-011-011-0000 20-10-202-019-0000 20-13-409-007-0000 20-13-409-007-0000 20-13-409-007-0000 20-13-418-032-0000 20-03-414-032-0000 20-03-213-0000 20-03-213-0000 20-03-213-0000 20-03-213-0000 20-03-213-0000 20-03-213-0000 20-03-213-0000 20-03-213-0000 20-03-213-0000 20-03-213-0000 20-03-213-0000 20-03-213-0000 20-03-213-0000 20-03-213-0000 20-03-213-0000 20-03-213-0000 20-03-213-001-0000 20-03-213-001-0000 20-03-213-001-0000 20-03-213-001-0000 20-03-213-001-0000 20-03-418-048-0000 20-03-418-048-0000 20-03-418-048-0000 20-03-418-048-0000 20-03-418-048-0000 20-03-418-048-0000 20-03-418-048-0000 20-03-418-048-0000 20-03-418-048-0000 20-03-418-048-0000 20-03-418-048-0000 20-03-418-048-0000 20-03-418-048-0000 20-03-418-048-0000 20-03-418-048-0000 | 3923 S DR MARTIN LUTHER KING JR DR 5340 S LOWE AVE 430 E 48TH PL 148 W SWANN ST 3706 S WABASH AVE 5337 S INDIANA AVE 4738 S ST LAWRENCE AVE 44515 VINCENNES AVE 5645 S WENTWORTH AVE 5246 S CALUMET AVE 3723 S LA SALLE ST 5404 S SHELDS AVE 4510 S VINCENNES AVE 4816 S INDIANA AVE 521E OAKWOOD BLVD 3638 S WABASH AVE 4232 S CALUMET AVE 4232 S CALUMET AVE 4290 S CALUMET AVE 4510 S WINCENNES AVE 4409 S CALUMET AVE 4500 S S HIELDS AVE 4500 S S HIELDS AVE 4500 S S HIELDS AVE 4500 S S LA SALLE ST 542 S S HIELDS AVE 5500 S PRINCETON AVE 4409 S CALUMET AVE 4500 S PRINCETON AVE 4201 S CALUMET AVE 4500 S PRINCETON AVE 4201 S CALUMET AVE 4203 S PRINCETON AVE 4201 S CALUMET AVE 4363 S PRINCETON AVE 4548 S CHAMPILAIN AVE 4847 S STATE ST 4453 S PRINCETON AVE 5618 S LA SALLE ST | Owned by City | RM-5 RS-3 RM-5 RS-3 RM-5 RM-5 RM-5 RM-5 RM-5 RM-5 RM-5 RM-5 | 3 GRAND BOULEVARD 3 NEW CITY 3 GRAND BOULEVARD 3 FULLER PARK 3 DOUGLAS 3 WASHINGTON PARK 3 GRAND BOULEVARD 3 FULLER PARK 4 GRAND BOULEVARD 3 FARND BOULEVARD 3 GRAND BOULEVARD 3 FARND BOULEVARD 3 FARND BOULEVARD | Partially Verified - Unverified - Partially Verified - | |
| 20-03-200-007-0000 20-09-318-041-0000 20-10-207-022-0000 20-04-443-025-0000 17-34-313-008-0000 20-10-311-011-0000 20-10-202-019-0000 20-16-204-028-0000 20-16-204-028-0000 20-16-204-028-0000 20-13-33-415-008-0000 20-09-414-032-0000 20-09-414-032-0000 20-03-414-030-0000 20-03-203-027-0000 17-34-306-026-0000 20-03-120-302-0000 20-03-120-0000 20-03-120-0000 20-03-118-026-0000 20-10-108-0000 20-09-416-087-0000 20-09-416-087-0000 20-09-416-087-0000 20-09-31-06-029-0000 20-03-31-06-029-0000 20-03-31-06-029-0000 20-03-31-06-029-0000 20-03-31-06-029-0000 20-03-31-06-029-0000 20-03-31-06-029-0000 20-03-31-06-029-0000 20-03-418-048-0000 20-03-418-048-0000 20-03-416-048-0000 20-03-416-048-0000 20-03-416-048-0000 20-03-416-048-0000 20-03-416-048-0000 20-03-16-024-0000 | 3923 S DR MARTIN LUTHER KING JR DR 5340 S LOWE AVE 430 E 48TH PL 148 W SWANN ST 3706 S WABASH AVE 5337 S INDIANA AVE 4738 S ST LAWRENCE AVE 4451 S VINCENNES AVE 5645 S WENTWORTH AVE 5246 S CALUMET AVE 3723 S LA SALLE ST 5404 S SHIELDS AVE 4510 S VINCENNES AVE 4521 S CALUMET AVE 4532 S SHIELDS AVE 4597 S CALUMET AVE 4490 S CALUMET AVE 4591 S CALUMET AVE 4591 S CALUMET AVE 4505 S LA SALLE ST 5426 S WABASH AVE 4536 S WABASH AVE 4548 S CHAMPLAIN AVE 4548 S CHAMPLAIN AVE 4548 S CHAMPLAIN AVE 4548 S S CHAMPLAIN AVE 4548 S S CHAMPLAIN AVE 4548 S S CHAMPLAIN AVE 45618 S LA SALLE ST 5659 S LA SALLE ST | Owned by City | RM-5 RS-3 RM-5 RS-3 RM-5 RM-5 RM-5 RM-5 RM-5 RM-5 RM-5 RM-5 | 3 GRAND BOULEVARD 3 NEW CITY 3 GRAND BOULEVARD 3 FULLER PARK 3 DOUGLAS 3 WASHINGTON PARK 3 GRAND BOULEVARD 3 GRAND BOULEVARD 3 GRAND BOULEVARD 3 ENGLEWOOD 3 WASHINGTON PARK 3 GRAND BOULEVARD 3 FOR AND BOULEVARD 3 FULLER PARK 4 GRAND BOULEVARD 3 FULLER PARK 5 GRAND BOULEVARD 5 FULLER PARK 6 GRAND BOULEVARD 7 FULLER PARK 7 GRAND BOULEVARD 7 FULLER PARK 8 GRAND BOULEVARD 9 GRAND BOULEVARD 9 GRAND BOULEVARD 1 GRAND BOULEVARD 1 GRAND BOULEVARD 1 GRAND BOULEVARD 2 GRAND BOULEVARD 3 GRAND BOULEVARD 3 GRAND BOULEVARD 3 GRAND BOULEVARD 4 GRAND BOULEVARD 5 GRAND BOULEVARD 6 GRAND BOULEVARD 7 | Partially Verified - Partially | |
| 20-03-200-007-0000 20-09-318-041-0000 20-10-207-022-0000 20-04-443-025-0000 17-34-313-008-0000 20-10-311-011-0000 20-10-202-019-0000 20-10-305-047-0000 20-10-305-047-0000 20-10-305-047-0000 20-3414-032-0000 20-3414-032-0000 20-3414-032-0000 20-3414-032-0000 20-3414-030-0000 20-32-302-70000 17-34-306-026-0000 20-32-303-027-0000 17-34-306-026-0000 20-31-310-020-0000 20-31-31-005-0000 20-03-311-005-0000 20-03-311-005-0000 20-03-311-005-0000 20-03-311-005-0000 20-03-311-005-0000 20-03-311-005-0000 20-03-311-005-0000 20-03-311-005-0000 20-03-311-005-0000 20-03-311-005-0000 20-03-311-005-0000 20-03-311-005-0000 20-03-311-005-0000 20-03-311-005-0000 20-03-311-005-0000 20-03-311-005-0000 20-03-311-005-0000 20-03-311-005-0000 20-03-311-005-0000 20-03-311-005-0000 20-03-311-005-0000 20-03-311-005-0000 20-03-311-005-0000 20-03-311-005-0000 20-03-311-005-0000 20-03-311-005-0000 20-03-311-005-0000 | 3923 S DR MARTIN LUTHER KING JR DR 5340 S LOWE AVE 430 E 48TH PL 148 W SWANN ST 3706 S WABASH AVE 5337 S INDIANA AVE 4738 S ST LAWRENCE AVE 4451 S VINCENNES AVE 5645 S WENTWORTH AVE 5246 S CALUMET AVE 3723 S LA SALLE ST 5404 S SHIELDS AVE 4510 S VINCENNES AVE 4511 S TO SALLE ST 5134 S LOWE AVE 524 S S HELDOS AVE 4007 S CALUMET AVE 4009 S CALUMET AVE 4009 S CALUMET AVE 4009 S CALUMET AVE 5500 S LA SALLE ST 5426 S SHELDOS AVE 5500 S PRINCETON AVE 4201 S CALUMET AVE 4361 S VINDENS AVE 4548 S CHAMPLAIN AVE 4447 S STATE ST 4445 S PRINCETON AVE 5618 S LA SALLE ST 5659 S LA SALLE ST 5659 S LA SALLE ST | Owned by City | RM-5 RS-3 RM-5 RS-3 RM-5 RM-5 RM-5 RM-5 RM-5 RM-5 RM-5 RM-5 | 3 GRAND BOULEVARD 3 NEW CITY 3 GRAND BOULEVARD 3 FULLER PARK 3 DOUGLAS 3 WASHINGTON PARK 3 GRAND BOULEVARD 3 GRAND BOULEVARD 3 GRAND BOULEVARD 3 ENGLEWOOD 3 WASHINGTON PARK 3 GRAND BOULEVARD 4 GRAND BOULEVARD 5 GRAND BOULEVARD 7 ENGLEWOOD 7 FULLER PARK 7 FULLER PARK 8 GRAND BOULEVARD 9 FULLER PARK 9 GRAND BOULEVARD 9 GRAND BOULEVARD 1 GRAND BOULEVARD 1 GRAND BOULEVARD 1 GRAND BOULEVARD 1 GRAND BOULEVARD 2 GRAND BOULEVARD 3 GRAND BOULEVARD 3 GRAND BOULEVARD 4 GRAND BOULEVARD 5 GRAND BOULEVARD 6 GRAND BOULEVARD 7 FULLER PARK 8 GRAND BOULEVARD 9 GRAND BOULEVARD 9 GRAND BOULEVARD 1 GRAND BOULEVARD 2 GRAND BOULEVARD 3 GRAND BOULEVARD 3 GRAND BOULEVARD 3 GRAND BOULEVARD 3 GRAND BOULEVARD 4 GRAND BOULEVARD 5 GRAND BOULEVARD 5 GRAND BOULEVARD 6 GRAND BOULEVARD 7 GRAND BOULEVARD 7 GRAND BOULEVARD 8 GRAND BOULEVARD 9 GRAND BOULEVARD | Partially Verified - | |
| 20-03-200-007-0000 20-09-318-041-0000 20-10-207-022-0000 20-04-443-025-0000 17-34-313-008-0000 20-10-202-019-0000 20-10-202-019-0000 20-10-202-019-0000 20-10-305-047-0000 20-10-305-047-0000 20-10-305-047-0000 20-3141-032-0000 20-3141-032-0000 20-3141-030-0000 20-3141-030-0000 20-312-038-0000 20-312-038-0000 20-312-038-0000 20-312-038-0000 20-31-31-005-0000 20-31-31-005-0000 20-03-118-028-0000 20-03-118-028-0000 20-03-118-028-0000 20-03-118-028-0000 20-03-118-028-0000 20-03-118-028-0000 20-03-118-028-0000 20-03-118-028-0000 20-03-118-028-0000 20-03-118-028-0000 20-03-118-028-0000 20-03-118-028-0000 20-03-118-028-0000 20-03-118-028-0000 20-03-118-028-0000 20-03-118-028-0000 20-03-118-028-0000 20-03-118-028-0000 20-03-118-048-0000 20-03-118-048-0000 20-03-118-048-0000 20-03-118-048-0000 20-03-118-048-0000 20-10-106-042-0000 20-16-204-050-0000 20-16-205-016-0000 20-16-205-016-0000 20-13-310-027-0000 | 3923 S DR MARTIN LUTHER KING JR DR 5340 S LOWE AVE 430 E 48TH PL 148 W SWANN ST 3706 S WABASH AVE 5337 S INDIANA AVE 4738 S ST LAWRENCE AVE 4451 S VINCENNES AVE 5645 S WENTWORTH AVE 5246 S CALUMET AVE 3723 S LA SALLE ST 5404 S SHIELDS AVE 4510 S VINCENNES AVE 4510 S VINCENNES AVE 4510 S VINCENNES AVE 4510 S VINCENNES AVE 4516 S INDIANA AVE 521 E OAKWOOD BLVD 3638 S WABASH AVE 4232 S CALUMET AVE 4323 S CALUMET AVE 4390 S SALUS SHIELDS AVE 4409 S CALUMET AVE 4509 S S LA SALLE ST 5559 S LA SALLE ST 5509 S PRINCETON AVE 4201 S CALUMET AVE 4201 S CALUMET AVE 4306 S WABASH AVE 421 S CALUMET AVE 4328 S CHAMPLAIN AVE 4449 S CALUMET AVE 4548 S CHAMPLAIN AVE 4545 S PRINCETON AVE 4546 S ASALLE ST 5559 S LA SALLE ST 5559 S LA SALLE ST | Owned by City | RM-5 RS-3 RM-5 RS-3 RM-5 RM-5 RM-5 RM-5 RM-5 RM-5 RM-5 RM-5 | 3 GRAND BOULEVARD 3 NEW CITY 3 FULLER PARK 3 DOUGLAS 3 WASHINGTON PARK 3 GRAND BOULEVARD 4 GRAND BOULEVARD 5 GRAND BOULEVARD 5 GRAND BOULEVARD 5 GRAND BOULEVARD 6 GRAND BOULEVARD 7 GRAND BOULEVARD | Partially Verified - Partially | |
| 20-03-200-007-0000 20-09-318-041-0000 20-10-207-022-0000 20-04-443-025-0000 17-34-313-008-0000 20-10-311-011-0000 20-10-202-019-0000 20-10-305-047-0000 20-10-305-047-0000 20-10-305-047-0000 20-3414-032-0000 20-3414-032-0000 20-3414-032-0000 20-3414-032-0000 20-3414-030-0000 20-32-302-70000 17-34-306-026-0000 20-32-303-027-0000 17-34-306-026-0000 20-31-310-020-0000 20-31-31-005-0000 20-03-311-005-0000 20-03-311-005-0000 20-03-311-005-0000 20-03-311-005-0000 20-03-311-005-0000 20-03-311-005-0000 20-03-311-005-0000 20-03-311-005-0000 20-03-311-005-0000 20-03-311-005-0000 20-03-311-005-0000 20-03-311-005-0000 20-03-311-005-0000 20-03-311-005-0000 20-03-311-005-0000 20-03-311-005-0000 20-03-311-005-0000 20-03-311-005-0000 20-03-311-005-0000 20-03-311-005-0000 20-03-311-005-0000 20-03-311-005-0000 20-03-311-005-0000 20-03-311-005-0000 20-03-311-005-0000 20-03-311-005-0000 20-03-311-005-0000 | 3923 S DR MARTIN LUTHER KING JR DR 5340 S LOWE AVE 430 E 48TH PL 148 W SWANN ST 3706 S WABASH AVE 5337 S INDIANA AVE 4738 S ST LAWRENCE AVE 44515 VINCENNES AVE 54615 S WENTWORTH AVE 5246 S CALUMET AVE 3723 S LA SALLE ST 5404 S SHIELDS AVE 4510 S VINCENNES AVE 4511 S VINCENNES AVE 4512 S CALUMET AVE 4323 S CALUMET AVE 4323 C SCALUMET AVE 409 S CALUMET AVE 409 S CALUMET AVE 409 S CALUMET AVE 5500 S LA SALLE ST 5426 S SHIELDS AVE 5300 S PRINCETON AVE 4510 S CHAUMET AVE 4548 S CHAMPLAIN AVE 4548 S CHAMPLAIN AVE 4548 S CHAMPLAIN AVE 4548 S CHAMPLAIN AVE 5618 S LA SALLE ST 5659 S LA SALLE ST 56428 S INDIANA AVE | Owned by City | RM-5 RS-3 RM-5 RS-3 RM-5 RM-5 RM-5 RM-5 RM-5 RM-5 RM-5 RM-5 | 3 GRAND BOULEVARD 3 NEW CITY 3 GRAND BOULEVARD 3 FULLER PARK 3 DOUGLAS 3 WASHINGTON PARK 3 GRAND BOULEVARD 3 GRAND BOULEVARD 3 GRAND BOULEVARD 3 ENGLEWOOD 3 WASHINGTON PARK 3 GRAND BOULEVARD 4 GRAND BOULEVARD 5 GRAND BOULEVARD 5 FULLER PARK 5 GRAND BOULEVARD 6 GRAND BOULEVARD 7 FULLER PARK 7 FULLER PARK 7 FULLER PARK 8 GRAND BOULEVARD 9 GRAND BOULEVARD 9 GRAND BOULEVARD 1 GRAND BOULEVARD 2 GRAND BOULEVARD 3 GRAND BOULEVARD 3 GRAND BOULEVARD 4 GRAND BOULEVARD 5 GRAND BOULEVARD 5 GRAND BOULEVARD 6 GRAND BOULEVARD 7 GRAND BOULEVARD | Partially Verified - Partially | |
| 20-03-200-007-0000 20-09-318-041-0000 20-10-207-022-0000 20-04-443-025-0000 17-34-313-008-0000 20-10-202-019-0000 20-10-202-019-0000 20-10-202-019-0000 20-10-305-047-0000 20-10-305-047-0000 20-10-305-047-0000 20-3141-032-0000 20-3141-032-0000 20-3141-030-0000 20-3141-030-0000 20-312-038-0000 20-312-038-0000 20-312-038-0000 20-312-038-0000 20-31-31-005-0000 20-31-31-005-0000 20-03-118-028-0000 20-03-118-028-0000 20-03-118-028-0000 20-03-118-028-0000 20-03-118-028-0000 20-03-118-028-0000 20-03-118-028-0000 20-03-118-028-0000 20-03-118-028-0000 20-03-118-028-0000 20-03-118-028-0000 20-03-118-028-0000 20-03-118-028-0000 20-03-118-028-0000 20-03-118-028-0000 20-03-118-028-0000 20-03-118-028-0000 20-03-118-028-0000 20-03-118-048-0000 20-03-118-048-0000 20-03-118-048-0000 20-03-118-048-0000 20-03-118-048-0000 20-10-106-042-0000 20-16-204-050-0000 20-16-205-016-0000 20-16-205-016-0000 20-13-310-027-0000 | 3923 S DR MARTIN LUTHER KING JR DR 5340 S LOWE AVE 430 E 48TH PL 148 W SWANN ST 3706 S WABASH AVE 5337 S INDIANA AVE 4738 S ST LAWRENCE AVE 4451 S VINCENNES AVE 5645 S WENTWORTH AVE 5246 S CALUMET AVE 3723 S LA SALLE ST 5404 S SHIELDS AVE 4510 S VINCENNES AVE 4510 S VINCENNES AVE 4510 S VINCENNES AVE 4510 S VINCENNES AVE 4516 S INDIANA AVE 521 E OAKWOOD BLVD 3638 S WABASH AVE 4232 S CALUMET AVE 4323 S CALUMET AVE 4390 S SALUS SHIELDS AVE 4409 S CALUMET AVE 4509 S S LA SALLE ST 5559 S LA SALLE ST 5509 S PRINCETON AVE 4201 S CALUMET AVE 4201 S CALUMET AVE 4306 S WABASH AVE 421 S CALUMET AVE 4328 S CHAMPLAIN AVE 4449 S CALUMET AVE 4548 S CHAMPLAIN AVE 4545 S PRINCETON AVE 4546 S ASALLE ST 5559 S LA SALLE ST 5559 S LA SALLE ST | Owned by City | RM-5 RS-3 RM-5 RS-3 RM-5 RM-5 RM-5 RM-5 RM-5 RM-5 RM-5 RM-5 | 3 GRAND BOULEVARD 3 NEW CITY 3 FULLER PARK 3 DOUGLAS 3 WASHINGTON PARK 3 GRAND BOULEVARD 4 GRAND BOULEVARD 5 GRAND BOULEVARD 5 GRAND BOULEVARD 5 GRAND BOULEVARD 6 GRAND BOULEVARD 7 GRAND BOULEVARD | Partially Verified - Partially | |
| 20-03-200-007-0000 20-03-18-041-0000 20-10-207-022-0000 20-04-443-025-0000 17-34-313-008-0000 20-10-311-011-0000 20-10-202-019-0000 20-10-305-047-0000 20-10-305-047-0000 20-10-305-047-0000 20-03-414-032-0000 20-03-414-032-0000 20-03-414-032-0000 20-03-414-030-0000 20-03-418-014-0000 20-03-203-027-0000 17-34-306-026-0000 20-03-118-026-0000 20-03-118-026-0000 20-03-118-026-0000 20-03-118-028-0000 20-03-118-028-0000 20-03-118-028-0000 20-03-118-028-0000 20-03-118-028-0000 20-03-118-028-0000 20-03-118-028-0000 20-03-118-028-0000 20-03-118-028-0000 20-03-118-028-0000 20-03-118-028-0000 20-03-118-028-0000 20-03-118-028-0000 20-03-118-028-0000 20-03-118-028-0000 20-03-118-028-0000 20-03-118-038-0000 20-03-118-038-0000 20-03-118-038-0000 20-03-118-038-0000 20-03-118-038-0000 20-03-118-038-0000 20-03-118-038-0000 20-03-118-038-0000 20-03-118-038-0000 20-03-118-038-0000 20-03-118-038-0000 20-03-118-038-0000 20-03-118-038-0000 20-03-118-038-0000 20-03-118-038-0000 20-03-118-038-0000 20-03-118-038-0000 20-03-118-038-0000 20-03-118-038-0000 20-03-118-038-0000 20-03-118-038-0000 20-03-118-038-0000 20-03-118-038-0000 20-03-118-038-0000 20-03-118-038-0000 20-03-118-038-0000 20-03-118-038-0000 20-03-118-038-0000 | 3923 S DR MARTIN LUTHER KING JR DR 5340 S LOWE AVE 430 E 48TH PL 148 W SWANN ST 3706 S WABASH AVE 5337 S INDIANA AVE 4738 S ST LAWRENCE AVE 44515 VINCENNES AVE 54615 S WENTWORTH AVE 5246 S CALUMET AVE 3723 S LA SALLE ST 5404 S SHIELDS AVE 4510 S VINCENNES AVE 4511 S VINCENNES AVE 4512 S CALUMET AVE 4323 S CALUMET AVE 4323 C SCALUMET AVE 409 S CALUMET AVE 409 S CALUMET AVE 409 S CALUMET AVE 5500 S LA SALLE ST 5426 S SHIELDS AVE 5300 S PRINCETON AVE 4510 S CHAUMET AVE 4548 S CHAMPLAIN AVE 4548 S CHAMPLAIN AVE 4548 S CHAMPLAIN AVE 4548 S CHAMPLAIN AVE 5618 S LA SALLE ST 5659 S LA SALLE ST 56428 S INDIANA AVE | Owned by City | RM-5 RS-3 RM-5 RS-3 RM-5 RM-5 RM-5 RM-5 RM-5 RM-5 RM-5 RM-5 | 3 GRAND BOULEVARD 3 NEW CITY 3 GRAND BOULEVARD 3 FULLER PARK 3 DOUGLAS 3 WASHINGTON PARK 3 GRAND BOULEVARD 3 GRAND BOULEVARD 3 GRAND BOULEVARD 3 ENGLEWOOD 3 WASHINGTON PARK 3 GRAND BOULEVARD 4 GRAND BOULEVARD 5 GRAND BOULEVARD 5 FULLER PARK 5 GRAND BOULEVARD 6 GRAND BOULEVARD 7 FULLER PARK 7 FULLER PARK 7 FULLER PARK 8 GRAND BOULEVARD 9 GRAND BOULEVARD 9 GRAND BOULEVARD 1 GRAND BOULEVARD 2 GRAND BOULEVARD 3 GRAND BOULEVARD 3 GRAND BOULEVARD 4 GRAND BOULEVARD 5 GRAND BOULEVARD 5 GRAND BOULEVARD 6 GRAND BOULEVARD 7 GRAND BOULEVARD | Partially Verified - Partially | |
| 20-03-200-007-0000 20-09-318-041-0000 20-10-207-022-0000 20-04-443-025-0000 17-34-313-008-0000 20-10-202-019-0000 20-10-202-019-0000 20-10-202-019-0000 20-10-305-047-0000 20-10-305-047-0000 20-10-305-047-0000 20-3141-032-0000 20-3141-032-0000 20-3141-030-0000 20-3141-030-0000 20-312-038-0000 20-312-038-0000 20-312-038-0000 20-312-038-0000 20-31-31-005-0000 20-31-31-005-0000 20-31-31-005-0000 20-31-31-005-0000 20-31-31-005-0000 20-31-31-005-0000 20-31-31-005-0000 20-31-31-005-0000 20-31-31-005-0000 20-31-31-005-0000 20-31-31-005-0000 20-09-414-053-0000 20-09-414-053-0000 20-09-414-053-0000 20-09-416-087-0000 20-03-118-048-0000 20-03-118-048-0000 20-10-106-042-0000 20-16-204-050-0000 20-16-204-050-0000 20-16-205-016-0000 20-16-205-016-0000 20-13-310-027-0000 20-13-310-027-0000 20-13-310-027-0000 20-16-205-016-0000 20-16-205-016-0000 20-16-205-016-0000 20-16-205-016-0000 20-16-305-043-0000 | 3923 S DR MARTIN LUTHER KING JR DR 5340 S LOWE AVE 430 E 48TH PL 148 W SWANN ST 3706 S WABASH AVE 5337 S INDIANA AVE 4738 S ST LAWRENCE AVE 4451 S VINCENNES AVE 5645 S WENTWORTH AVE 5246 S CALUMET AVE 3723 S LA SALLE ST 5404 S SHIELDS AVE 4510 S VINCENNES AVE 4510 S VINCENNES AVE 4510 S VINCENNES AVE 4510 S VINCENNES AVE 4516 S INDIANA AVE 521 E OAKWOOD BLVD 3638 S WABASH AVE 4232 S CALUMET AVE 432 S CALUMET AVE 4390 S CALUMET AVE 4390 S CALUMET AVE 4409 S CALUMET AVE 4409 S CALUMET AVE 4409 S CALUMET AVE 4510 S SHIELDS AVE 5500 S PRINCETON AVE 4201 S CALUMET AVE 4201 S CALUMET AVE 4361 S WABASH AVE 4251 S CALUMET AVE 4361 S SHIELDS AVE 5406 S SHIELDS AVE 5500 S PRINCETON AVE 4201 S CALUMET AVE 4363 S CHAMPLAIN AVE 4445 S CALUMET AVE 4548 S CHAMPLAIN AVE 4548 S CHAMPLAIN AVE 4548 S CALUMET AVE 5659 S LA SALLE ST | Owned by City | RM-5 RS-3 RM-5 RS-3 RM-5 RM-5 RM-5 RM-5 RM-5 RM-5 RM-5 RM-5 | 3 GRAND BOULEVARD 3 NEW CITY 3 GRAND BOULEVARD 3 FULLER PARK 3 DOUGLAS 3 WASHINGTON PARK 3 GRAND BOULEVARD 4 GRAND BOULEVARD 5 GRAND BOULEVARD 5 GRAND BOULEVARD 6 GRAND BOULEVARD 7 FULLER PARK 7 GRAND BOULEVARD | Partially Verified - Partially | |
| 20-03-200-007-0000 20-03-18-041-0000 20-10-207-022-0000 20-04-443-025-0000 17-34-313-008-0000 20-10-311-011-0000 20-10-202-019-0000 20-10-305-047-0000 20-10-305-047-0000 20-10-305-047-0000 20-03-414-032-0000 20-03-414-032-0000 20-03-414-032-0000 20-03-414-032-0000 20-03-418-014-0000 20-03-203-027-0000 17-34-306-026-0000 20-03-118-026-0000 20-03-118-026-0000 20-03-118-026-0000 20-03-118-028-0000 20-03-118-028-0000 20-03-118-028-0000 20-03-118-028-0000 20-03-118-028-0000 20-03-118-028-0000 20-03-118-028-0000 20-03-118-028-0000 20-03-118-028-0000 20-03-118-028-0000 20-03-118-028-0000 20-03-118-038-0000 20-03-118-038-0000 20-03-118-038-0000 20-03-118-038-0000 20-03-118-038-0000 20-03-118-038-0000 20-03-118-038-0000 20-03-118-038-0000 20-03-118-038-0000 20-03-118-038-0000 20-03-118-038-0000 20-03-118-038-0000 20-03-118-038-0000 20-03-118-038-0000 20-03-118-038-0000 20-03-118-038-0000 20-03-118-038-0000 20-03-118-038-0000 20-03-118-038-0000 20-03-118-038-0000 20-03-118-038-0000 20-03-118-038-0000 20-03-118-038-0000 20-03-118-038-0000 20-03-118-038-0000 20-03-118-038-0000 20-03-118-038-0000 20-03-118-038-0000 20-03-118-038-0000 20-03-118-038-0000 20-03-118-038-0000 20-03-118-038-0000 20-03-118-038-00000 20-03-118-038-0000 20-03-118-038-0000 20-03-118-038-0000 20-03-118-038-0000 20-03-118-038-0000 20-03-118-038-0000 20-03-118-038-0000 20-03-118-038-0000 20-03-118-038-0000 20-03-118-038-000000 20-03-118-038-00000 20-03-118-038-00000 20-03-118-038-000000000000000000000000000 | 3923 S DR MARTIN LUTHER KING JR DR 5340 S LOWE AVE 430 E 48TH PL 148 W SWANN ST 3706 S WABASH AVE 5337 S INDIANA AVE 4738 S ST LAWRENCE AVE 4451 S VINCENNES AVE 5645 S WENTWORTH AVE 5246 S CALUMET AVE 3723 S LA SALE ST 5404 S SHIELDS AVE 4510 S VINCENNES AVE 4511 S TURE AVE 4521 S CALUMET AVE 4521 S CALUMET AVE 4509 S CALUMET AVE 4509 S CALUMET AVE 4509 S CALUMET AVE 4509 S CALUMET AVE 4501 S CALUMET AVE 4508 S WABASH AVE 4508 S WABASH AVE 4508 S WABASH AVE 4508 S CHAMPLAIN AVE 4508 S CHAMPLAIN AVE 4508 S CHAMPLAIN AVE 4508 S CHAMPLAIN AVE 4508 S PRINCETON AVE 5618 S LA SALLE ST 5659 S LA SALLE ST 5659 S LA SALLE ST 5644 S CALUMET AVE 5648 S LA SALLE ST 5644 S LA SALLE ST 5644 S LA SALLE ST 5645 S LA SALLE ST 5644 S LA SALLE ST 5645 S LA SALLE ST 5644 S LA SALLE ST 5645 S LA SALLE ST 5644 S LA SALLE ST 5645 S LA SALLE ST 5645 S LA SALLE ST 5646 S LA SALLE ST 5646 S LA SALLE ST 5646 S LA SALLE ST 5647 S CALUMET AVE 5648 S LA SALLE ST | Owned by City | RM-5 RS-3 RM-5 RS-3 RM-5 RM-5 RM-5 RM-5 RM-5 RM-5 RM-5 RM-5 | 3 GRAND BOULEVARD 3 NEW CITY 3 GRAND BOULEVARD 3 FULLER PARK 3 DOUGLAS 3 WASHINGTON PARK 3 GRAND BOULEVARD 3 GRAND BOULEVARD 3 GRAND BOULEVARD 3 ENGLEWOOD 3 WASHINGTON PARK 3 GRAND BOULEVARD 4 GRAND BOULEVARD 5 ENGLEWOOD 5 GRAND BOULEVARD 6 GRAND BOULEVARD 7 FULLER PARK 7 FULLER PARK 7 FULLER PARK 8 GRAND BOULEVARD 9 FULLER PARK 9 GRAND BOULEVARD 1 GRAND BOULEVARD 1 GRAND BOULEVARD 1 GRAND BOULEVARD 2 GRAND BOULEVARD 3 GRAND BOULEVARD 4 GRAND BOULEVARD 5 GRAND BOULEVARD 6 GRAND BOULEVARD 7 FULLER PARK 8 GRAND BOULEVARD 9 GRAND BOULEVARD 9 GRAND BOULEVARD 1 GRAND BOULEVARD 1 GRAND BOULEVARD 1 GRAND BOULEVARD 2 GRAND BOULEVARD 3 GRAND BOULEVARD 3 GRAND BOULEVARD 4 GRAND BOULEVARD 5 GRAND BOULEVARD 6 GRAND BOULEVARD 7 GRAND BOULEVARD 7 GRAND BOULEVARD 7 GRAND BOULEVARD 7 GRAND BOULEVARD 8 GRAND BOULEVARD 8 GRAND BOULEVARD 9 GRAND B | Partially Verified - Partially | |
| 20-03-200-007-0000 20-09-318-041-0000 20-10-207-022-0000 20-04-443-025-0000 17-34-313-008-0000 20-10-311-011-0000 20-10-202-019-0000 20-10-305-047-0000 20-10-305-047-0000 20-10-305-047-0000 20-33-414-032-0000 20-33-414-032-0000 20-33-414-032-0000 20-33-414-032-0000 20-33-414-030-0000 20-33-414-030-0000 20-33-21-0000 20-33-11-0000 20-33-21-0000 20-33-21-0000 20-33-311-005-0000 20-33-311-005-0000 20-03-118-018-0000 20-03-118-018-0000 20-03-118-018-0000 20-03-118-018-0000 20-03-118-018-0000 20-03-118-018-0000 20-03-118-018-0000 20-03-118-018-0000 20-03-118-018-0000 20-03-118-018-0000 20-03-118-018-0000 20-03-118-018-0000 20-03-118-018-0000 20-03-118-018-0000 20-03-118-018-0000 20-03-118-018-0000 20-03-118-018-0000 20-03-118-018-0000 20-03-118-018-0000 20-10-106-042-0000 20-10-303-021-0000 20-10-303-021-0000 20-10-303-021-0000 20-10-305-043-0000 20-09-9110-0000 20-09-9110-0000 20-09-9110-0000 20-09-9110-0000 | 3923 S DR MARTIN LUTHER KING JR DR 5340 S LOWE AVE 430 E 48TH PL 148 W SWANN ST 3706 S WABASH AVE 5337 S INDIANA AVE 4738 S ST LAWRENCE AVE 4451 S VINCENNES AVE 5645 S WENTWORTH AVE 5246 S CALUMET AVE 3723 S LA SALLE ST 5404 S SHIELDS AVE 4510 S VINCENNES AVE 4511 S TO SALLE ST 5134 S LOWE AVE 5242 S SHELDOS AVE 4409 S CALUMET AVE 4409 S CALUMET AVE 4409 S CALUMET AVE 4505 S W ABASH AVE 5500 S LA SALLE ST 5426 S SHELDOS AVE 4701 S CALUMET AVE 4701 S CALUMET AVE 4701 S CALUMET AVE 4701 S CALUMET AVE 4703 S WABASH AVE 5618 S LA SALLE ST 5659 S LA SALLE ST 5446 S CALUMET AVE 5648 S LA SALLE ST 5446 S CALUMET AVE 5648 S LA SALLE ST 5724 S CALUMET AVE 5648 S LA SALLE ST 5724 S CALUMET AVE 5724 S SALLE ST 5724 S CALUMET AVE | Owned by City | RM-5 RS-3 RM-5 RS-3 RM-5 RM-5 RM-5 RM-5 RM-5 RM-5 RM-5 RM-5 | 3 GRAND BOULEVARD 3 NEW CITY 3 GRAND BOULEVARD 3 FULLER PARK 3 DOUGLAS 3 WASHINGTON PARK 3 GRAND BOULEVARD 3 GRAND BOULEVARD 3 GRAND BOULEVARD 3 ENGLEWOOD 3 WASHINGTON PARK 4 ARMOUR SQUARE 5 GRAND BOULEVARD 5 GRAND BOULEVARD 6 GRAND BOULEVARD 7 GRAND BOULEVARD 7 GRAND BOULEVARD 8 GRAND BOULEVARD 9 GRAND BOULEVARD 9 GRAND BOULEVARD 10 GRAND BOULEVARD 11 GRAND BOULEVARD 12 GRAND BOULEVARD 13 GRAND BOULEVARD 14 GRAND BOULEVARD 15 GRAND BOULEVARD 16 GRAND BOULEVARD 17 GRAND BOULEVARD 18 GRAND BOULEVARD 28 GRAND BOULEVARD 39 GRAND BOULEVARD 31 GRAND BOULEVARD 31 GRAND BOULEVARD 31 GRAND BOULEVARD 32 GRAND BOULEVARD 33 GRAND BOULEVARD 34 GRAND BOULEVARD 35 GRAND BOULEVARD 36 GRAND BOULEVARD 37 GRAND BOULEVARD 38 GRAND BOULEVARD 38 GRAND BOULEVARD 39 GRAND BOULEVARD 40 GRAND BOULEVARD 40 GRAND BOULEVARD 40 GRAND BOULEVARD 40 GRAND BOULEVARD 41 | Partially Verified - Partialy Verified - Partially Verified - Partialy Verified - Partialy Verified - Partialy Ver | |
| 20-03-200-007-0000 20-09-318-041-0000 20-10-207-022-0000 20-04-443-025-0000 17-34-313-008-0000 20-10-202-019-0000 20-10-202-019-0000 20-10-202-019-0000 20-10-305-047-0000 20-10-305-047-0000 20-10-305-047-0000 20-3141-032-0000 20-3141-032-0000 20-3141-030-0000 20-3141-030-0000 20-312-038-0000 20-312-038-0000 20-312-038-0000 20-312-038-0000 20-31-31-005-0000 20-31-31-005-0000 20-31-31-005-0000 20-31-31-005-0000 20-31-31-005-0000 20-31-31-005-0000 20-31-31-005-0000 20-31-31-005-0000 20-31-31-005-0000 20-31-31-005-0000 20-31-31-005-0000 20-31-31-005-0000 20-31-31-005-0000 20-31-31-005-0000 20-31-31-005-0000 20-31-31-005-0000 20-31-31-005-0000 20-31-31-005-0000 20-31-31-005-0000 20-31-31-005-0000 20-31-31-005-0000 20-31-31-005-0000 20-31-31-005-0000 20-31-31-005-0000 20-31-31-005-0000 20-31-31-005-0000 20-31-31-005-0000 20-31-31-005-0000 20-31-31-005-0000 20-31-31-005-0000 20-31-31-005-0000 20-31-31-005-0000 20-31-31-005-0000 20-31-31-005-0000 20-31-31-005-0000 20-31-31-005-0000 20-31-31-005-0000 20-31-31-005-0000 20-31-31-005-0000 20-31-31-005-0000 20-31-31-005-0000 20-31-31-005-0000 20-31-31-005-0000 20-31-31-005-0000 20-31-31-005-0000 20-31-31-005-0000 20-31-31-005-0000 20-31-31-005-0000 20-31-31-005-0000 20-31-31-005-0000 20-31-31-005-0000 20-31-31-005-0000 20-31-31-005-0000 20-31-31-005-0000 20-31-31-005-0000 20-31-31-005-0000 20-31-31-005-0000 20-31-31-005-0000 20-31-31-005-0000 20-31-31-005-0000 20-31-31-005-0000 20-31-31-005-0000 20-31-31-005-0000 20-31-31-005-0000 20-31-31-005-0000 20-31-31-005-0000 20-31-31-005-0000 20-31-31-005-0000 20-31-31-005-0000 20-31-31-005-0000 20-31-31-005-0000 20-31-31-005-0000 20-31-31-005-0000 20-31-305-0000 20-31-305-0000 20-31-305-0000 | 3923 S DR MARTIN LUTHER KING JR DR 5340 S LOWE AVE 430 E 48TH PL 148 W SWANN ST 3706 S WABASH AVE 5337 S INDIANA AVE 4738 S ST LAWRENCE AVE 4451 S VINCENNES AVE 5645 S WENTWORTH AVE 5246 S CALUMET AVE 3723 S LA SALLE ST 5404 S SHIELDS AVE 4510 S VINCENNES AVE 4816 S INDIANA AVE 5211 E OAKWOOD BLVD 3638 S WABASH AVE 4232 S CALUMET AVE 4323 S CALUMET AVE 4324 S SHIELDS AVE 43907 S CALUMET AVE 43907 S CALUMET AVE 4409 S CALUMET AVE 4409 S CALUMET AVE 4409 S CALUMET AVE 4500 S S HIELDS AVE 4409 S CALUMET AVE 4500 S PRINCETON AVE 4201 S CALUMET AVE 4303 S WABASH AVE 4516 S WABASH AVE 4517 S STATE ST 4446 S WABASH AVE 4518 S CHAMPLAIN AVE 4518 S CHAMPLAIN AVE 4518 S CALUMET AVE 4518 S CALUMET AVE 4518 S CHAMPLAIN AVE 4518 S CALUMET AVE 4526 S S STATE ST 4446 S CALUMET AVE 4531 S PRINCETON AVE 4545 S PRINCETON AVE 4545 S PRINCETON AVE 4546 S CALUMET AVE 4558 S CHAMPLAIN AVE 4558 S CALUMET AVE 4558 S CALUMET AVE 4559 S LA SALLE ST 5659 S PRINCETON AVE 5648 S LA SALLE ST 5659 S PRINCETON AVE 5640 S PRINCETON AVE 5640 S PRINCETON AVE 5640 S PRINCETON AVE | Owned by City | RM-5 RS-3 RM-5 RS-3 RM-5 RM-5 RM-5 RM-5 RM-5 RM-5 RM-5 RM-5 | 3 GRAND BOULEVARD 3 NEW CITY 3 GRAND BOULEVARD 3 FULLER PARK 3 DOUGLAS 3 WASHINGTON PARK 3 GRAND BOULEVARD 4 GRAND BOULEVARD 5 GRAND BOULEVARD 5 GRAND BOULEVARD 6 GRAND BOULEVARD 7 GRAND BOULE | Partially Verified - Unverified - | |
| 20-03-200-007-0000 20-03-18-041-0000 20-10-207-022-0000 20-04-443-025-0000 17-34-313-008-0000 20-10-311-011-0000 20-10-202-019-0000 20-10-305-047-0000 20-10-305-047-0000 20-10-305-047-0000 20-33-414-032-0000 20-33-414-032-0000 20-33-414-032-0000 20-33-414-032-0000 20-33-414-030-0000 20-33-414-030-0000 20-33-14-030-0000 20-33-13-06-026-0000 20-302-040-0000 20-302-040-0000 20-302-040-0000 20-302-040-0000 20-302-040-0000 20-302-040-0000 20-302-040-0000 20-302-040-0000 20-302-040-0000 20-302-040-0000 20-302-040-0000 20-302-040-0000 20-302-040-0000 20-302-040-0000 20-302-040-0000 20-302-040-0000 20-302-040-0000 20-302-040-0000 20-302-040-0000 20-302-040-0000 20-302-040-0000 20-302-040-0000 20-302-040-0000 20-302-040-0000 20-302-040-0000 20-302-040-0000 20-302-040-0000 20-302-0000 20-302-0000 20-302-0000 20-302-0000 20-302-0000 20-302-0000 20-302-0000 20-302-0000 20-302-0000 20-302-0000 20-302-0000 20-302-0000 20-302-0000 20-302-0000 20-302-0000 20-302-0000 20-302-0000 20-302-0000 20-302-0000 20-302-0000 20-302-0000 20-302-0000 20-302-0000 20-302-0000 20-302-0000 20-302-0000 20-302-0000 20-302-0000 20-302-0000 20-302-0000 20-302-0000 20-302-0000 20-302-0000 20-302-0000 20-302-0000 20-302-0000 20-302-0000 20-302-0000 20-302-0000 20-302-0000 20-302-0000 20-302-0000 20-302-0000 20-302-0000 20-302-0000 20-302-0000 20-302-0000 20-302-0000 20-302-0000 20-302-0000 20-302-0000 20-302-0000 20-302-0000 20-302-0000 20-302-0000 20-302-0000 20-302-0000 20-302-0000 20-302-0000 20-302-0000 20-302-0000 20-302-0000 20-302-0000 20-302-0000 20-302-0000 20-302-0000 20-302-0000 20-302-0000 20-302-0000 20-302-0000 20-302-0000 20-302-0000 20-302-0000 20-302-0000 | 3923 S DR MARTIN LUTHER KING JR DR 5340 S LOWE AVE 430 E 48TH PL 148 W SWANN ST 3706 S WABASH AVE 5337 S INDIANA AVE 4738 S ST LAWRENCE AVE 4451 S VINCENNES AVE 5645 S WENTWORTH AVE 5246 S CALUMET AVE 3723 S LA SALLE ST 5404 S SHIELDS AVE 4510 S VINCENNES AVE 4516 S INDIANA AVE 521 E OAKWOOD BLVD 3638 S WABASH AVE 4232 S CALUMET AVE 4325 S CALUMET AVE 4325 S CALUMET AVE 4409 S CALUMET AVE 4409 S CALUMET AVE 4409 S CALUMET AVE 5500 S LA SALLE ST 5426 S SHIELDS AVE 5300 S PRINCETON AVE 4538 S CHAMPLAIN AVE 4548 S IN SALLE ST 5465 S ALLE ST 5476 S SALLE ST 5477 S SALLE ST 5477 S SALLE ST 5478 S SALLE ST 5478 S SALLE ST 5578 S SALLE | Owned by City | RM-5 RS-3 RM-5 RS-3 RM-5 RM-5 RM-5 RM-5 RM-5 RM-5 RM-5 RM-5 | 3 GRAND BOULEVARD 3 NEW CITY 3 GRAND BOULEVARD 3 FULLER PARK 3 DOUGLAS 3 WASHINGTON PARK 3 GRAND BOULEVARD 3 GRAND BOULEVARD 3 GRAND BOULEVARD 3 ENGLEWOOD 3 WASHINGTON PARK 3 GRAND BOULEVARD 4 GRAND BOULEVARD 5 ENGLEWOOD 5 GRAND BOULEVARD 6 GRAND BOULEVARD 7 FULLER PARK 7 FULLER PARK 7 FULLER PARK 8 GRAND BOULEVARD 9 GRAND BOULEVARD 1 GRAND BOULEVARD 1 GRAND BOULEVARD 1 GRAND BOULEVARD 2 GRAND BOULEVARD 3 GRAND BOULEVARD 4 GRAND BOULEVARD 5 GRAND BOULEVARD 6 GRAND BOULEVARD 7 FULLER PARK 7 FULLER PARK 8 GRAND BOULEVARD 9 GRAND BOULEVARD 9 GRAND BOULEVARD 1 GRAND BOULEVARD 1 GRAND BOULEVARD 1 GRAND BOULEVARD 1 GRAND BOULEVARD 2 GRAND BOULEVARD 3 GRAND BOULEVARD 3 GRAND BOULEVARD 4 GRAND BOULEVARD 5 GRAND BOULEVARD 6 GRAND BOULEVARD 7 GRAND BOULEVARD 7 GRAND BOULEVARD 8 GRAND BOULEVARD 9 GRAND B | Partially Verified - Unverified - Partially Verified - Unverified - Partially Verified | |
| 20-03-200-007-0000 20-09-318-041-0000 20-10-207-022-0000 20-04-443-025-0000 17-34-313-008-0000 20-10-311-011-0000 20-10-302-011-00100 20-10-305-047-0000 20-10-305-047-0000 20-33-414-032-0000 20-33-414-032-0000 20-33-414-032-0000 20-33-414-030-0000 20-33-414-030-0000 20-33-11-010-0000 20-33-20-0000 20-33-11-0000 20-33-11-005-0000 20-33-11-005-0000 20-03-128-038-0000 20-03-128-038-0000 20-03-128-038-0000 20-03-138-038-0000 20-03-138-038-0000 20-03-138-038-0000 20-03-138-038-0000 20-03-138-038-0000 20-03-138-038-0000 20-03-138-038-0000 20-03-138-038-0000 20-03-138-038-0000 20-03-138-038-0000 20-03-138-038-0000 20-03-138-038-0000 20-03-138-038-0000 20-03-138-038-0000 20-03-138-038-0000 20-03-138-038-0000 20-03-138-038-0000 20-03-138-038-0000 20-10-106-042-00000 20-10-106-042-00000 20-10-108-038-03000 20-10-108-038-03000 20-10-108-038-03000 20-10-108-038-03000 20-10-108-038-03000 20-10-108-038-03000 20-10-108-038-03000 20-10-108-048-0600000 20-10-108-048-0600000 20-10-108-048-0600000 20-10-108-048-0600000 20-10-108-048-06000000 20-10-108-048-06000000 20-10-110-00000000000000000000000 | 3923 S DR MARTIN LUTHER KING JR DR 5340 S LOWE AVE 430 E 48TH PL 148 W SWANN ST 3706 S WABASH AVE 5337 S INDIANA AVE 4738 S ST LAWRENCE AVE 4451 S VINCENNES AVE 5465 S WENTWORTH AVE 5246 S CALUMET AVE 3723 S LA SALLE ST 5404 S SHIELDS AVE 4510 S VINCENNES AVE 4516 S INDIANA AVE 521 E OAKWOOD BLVD 3638 S WABASH AVE 4223 S CALUMET AVE 633 E 45TH ST 5134 S LOWE AVE 5314 S LOWE AVE 5425 S HIELDS AVE 4409 S CALUMET AVE 4409 S CALUMET AVE 4505 S LA SALLE ST 5426 S SHIELDS AVE 5500 S PRINCETON AVE 4201 S CALUMET AVE 4201 S CALUMET AVE 4308 S WABASH AVE 5505 S LA SALLE ST 5509 S LA SALLE ST 5659 S LA SALLE ST 5234 S CALUMET AVE 5648 S LA SALLE ST 5234 S CALUMET AVE 5648 S LA SALLE ST 5259 S LA SALLE ST 5254 S CALUMET AVE 5648 S LA SALLE ST 5254 S CALUMET AVE 5649 S PRINCETON AVE 4460 S PRINCETON AVE 4460 S PRINCETON AVE 4460 S PRINCETON AVE 4460 S PRINCETON AVE 5440 S PRINCETON AVE 5442 S PRINCETON AVE 5445 S S BLOWE AVE | Owned by City | RM-5 RS-3 RM-5 RS-3 RM-5 RM-5 RM-5 RM-5 RM-5 RM-5 RM-5 RM-5 | 3 GRAND BOULEVARD 3 NEW CITY 3 GRAND BOULEVARD 3 FULLER PARK 3 DOUGLAS 3 WASHINGTON PARK 3 GRAND BOULEVARD 4 GRAND BOULEVARD 5 GRAND BOULEVARD 7 GRAND BOULEVARD 8 GRAND BOULEVARD 9 GRAND BOULEVARD 9 GRAND BOULEVARD 1 GRAND BOULEVARD 1 FULLER PARK 1 FULLER PARK 2 GRAND BOULEVARD 3 GRAND BOULEVARD 3 GRAND BOULEVARD 4 GRAND BOULEVARD 5 GRAND BOULEVARD 6 GRAND BOULEVARD 7 G | Partially Verified - Unverified - Unverified - Unverified - Unverified - Partially Verified - Unverified - Unverif | |
| 20-03-200-007-0000 20-09-318-041-0000 20-10-207-022-0000 20-04-443-025-0000 17-34-313-008-0000 20-10-310-011-010000 20-10-202-019-0000 20-10-305-047-0000 20-10-305-047-0000 20-10-305-047-0000 20-10-305-047-0000 20-3141-032-0000 20-3141-032-0000 20-3141-032-0000 20-3141-032-0000 20-312-038-0000 20-312-038-0000 20-312-038-0000 20-312-038-0000 20-31-31-005-0000 20-31-31-005-0000 20-31-31-005-0000 20-31-31-005-0000 20-31-31-005-0000 20-31-31-005-0000 20-31-31-005-0000 20-31-31-005-0000 20-31-31-005-0000 20-31-31-005-0000 20-31-31-005-0000 20-31-31-005-0000 20-31-31-005-0000 20-31-31-005-0000 20-31-31-005-0000 20-31-31-005-0000 20-31-31-005-0000 20-31-31-005-0000 20-31-31-005-0000 20-31-31-005-0000 20-31-31-005-0000 20-31-31-005-0000 20-31-31-005-0000 20-31-31-005-0000 20-31-31-005-0000 20-31-31-005-0000 20-31-31-005-0000 20-31-31-005-0000 20-31-31-005-0000 20-31-31-005-0000 20-31-31-005-0000 20-31-31-005-0000 20-31-31-005-0000 20-31-31-005-0000 20-31-31-005-0000 20-31-31-005-0000 20-31-31-005-0000 20-31-31-005-0000 20-31-31-005-0000 20-31-31-005-0000 20-31-31-005-0000 20-31-31-005-0000 20-31-31-005-0000 20-31-31-005-0000 20-31-31-005-0000 20-31-31-005-0000 20-31-31-005-0000 20-31-31-005-0000 20-31-31-005-0000 20-31-31-005-0000 20-31-31-005-0000 20-31-31-005-0000 20-31-31-005-0000 20-31-31-005-0000 20-31-31-005-0000 20-31-31-005-0000 20-31-31-005-0000 20-31-31-005-0000 20-31-31-005-0000 20-31-31-005-0000 20-31-31-005-0000 20-31-31-005-0000 20-31-31-005-0000 20-31-31-005-0000 20-31-31-005-0000 20-31-31-005-0000 20-31-31-005-0000 20-31-31-005-0000 20-31-31-005-0000 20-31-31-005-0000 20-31-31-005-0000 20-31-31-005-0000 20-31-31-005-0000 20-31-31-005-0000 20-31-31-005-0000 20-31-31-005-0000 20-31-31-005-0000 20-31-31-005-0000 20-31-31-005-0000 20-31-31-005-0000 20-31-31-005-0000 20-31-31-005-0000 20-31-31-005-0000 20-31-31-005-0000000000000000000000000000 | 3923 S DR MARTIN LUTHER KING JR DR 5340 S LOWE AVE 430 E 48TH PL 148 W SWANN ST 3706 S WABASH AVE 5337 S INDIANA AVE 4738 S ST LAWRENCE AVE 4451 S VINCENNES AVE 5645 S WENTWORTH AVE 5246 S CALUMET AVE 3723 S LA SALLE ST 5404 S SHIELDS AVE 4510 S VINCENNES AVE 4510 S VINCENNES AVE 4510 S VINCENNES AVE 4510 S VINCENNES AVE 4516 S INDIANA AVE 521 E OAKWOOD BLVD 3638 S WABASH AVE 4232 S CALUMET AVE 4232 S CALUMET AVE 4390 S SALLE ST 5134 S LOWE AVE 5542 S SHIELDS AVE 4409 S CALUMET AVE 4409 S CALUMET AVE 4500 S PRINCETON AVE 4201 S CALUMET AVE 4303 S WABASH AVE 4215 S SHIELDS AVE 4201 S CALUMET AVE 4306 S WABASH AVE 4546 S WABASH AVE 4546 S WABASH AVE 4546 S WABASH AVE 4546 S CALUMET AVE 4306 S WABASH AVE 4548 S CHAMPLAIN AVE 4449 S CALUMET AVE 4361 S CALUMET AVE 4375 S STATE ST 4453 S PRINCETON AVE 4548 S CALUMET AVE 5548 S LA SALLE ST 5559 S PRINCETON AVE 4461 S CALUMET AVE 5248 S INDIANA AVE 4047 S CALUMET AVE 5248 S INDIANA AVE 4040 S PRINCETON AVE 4460 S PRINCETON AVE 5405 S PRINCETON AVE | Owned by City | RM-5 RS-3 RM-5 RS-3 RM-5 RM-5 RM-5 RM-5 RM-5 RM-5 RM-5 RM-5 | 3 GRAND BOULEVARD 3 NEW CITY 3 GRAND BOULEVARD 3 FULLER PARK 3 DOUGLAS 3 WASHINGTON PARK 3 GRAND BOULEVARD 4 GRAND BOULEVARD 5 FULLER PARK 5 GRAND BOULEVARD 6 GRAND BOULEVARD 7 GRAND BOULEVARD | Partially Verified - Unverified - Unv | |
| 20-03-200-007-0000 20-09-318-041-0000 20-10-207-022-0000 20-04-443-025-0000 17-34-313-008-0000 20-10-311-011-0000 20-10-202-019-0000 20-10-305-047-0000 20-10-305-047-0000 20-10-305-047-0000 20-33-414-032-0000 20-33-414-032-0000 20-33-414-032-0000 20-33-414-032-0000 20-33-414-030-0000 20-33-414-030-0000 20-33-414-030-0000 20-31-33-415-026-0000 20-31-33-415-026-0000 20-31-31-0000 20-31-31-0000 20-31-31-0000 20-31-31-0000 20-31-31-0000 20-31-31-0000 20-31-31-0000 20-31-31-0000 20-31-31-0000 20-31-31-0000 20-31-31-0000 20-31-31-0000 20-31-31-0000 20-31-31-0000 20-31-31-0000 20-31-31-0000 20-31-31-0000 20-31-31-0000 20-31-31-0000 20-31-31-0000 20-31-31-0000 20-31-31-0000 20-31-31-0000 20-31-31-0000 20-31-31-0000 20-31-31-0000 20-31-31-0000 20-31-31-0000 20-31-31-0000 20-31-31-0000 20-31-31-0000 20-31-31-0000 20-31-31-0000 20-31-31-0000 20-31-31-0000 20-31-31-0000 20-31-31-0000 20-31-31-0000 20-31-0000 20-31-0000 20-31-0000 20-31-0000 20-31-0000 20-31-0000 20-31-0000 20-31-0000 20-31-0000 20-31-0000 20-31-0000 20-31-0000 20-31-0000 20-31-0000 20-31-0000 20-31-0000 20-31-00000 20-31-00000 20-31-00000 20-31-00000 20-31-00000 20-31-00000 20-31-00000 20-31-00000 20-31-00000 | 3923 S DR MARTIN LUTHER KING JR DR 5340 S LOWE AVE 430 E 48TH PL 148 W SWANN ST 3706 S WABASH AVE 5337 S INDIANA AVE 4738 S ST LAWRENCE AVE 4451 S VINCENNES AVE 5645 S WENTWORTH AVE 5246 S CALUMET AVE 3723 S LA SALLE ST 5404 S SHIELDS AVE 4510 S VINCENNES AVE 4516 IS INDIANA AVE 521 E OAKWOOD BLVD 3638 S WABASH AVE 4232 S CALUMET AVE 4325 S CALUMET AVE 4325 S CALUMET AVE 4409 S CALUMET AVE 4409 S CALUMET AVE 4409 S CALUMET AVE 5300 S PRINCETON AVE 4510 S WABASH AVE 5300 S PRINCETON AVE 4510 S VARABSH AVE 4548 S CHAMPLAIN AVE 4548 S IN SALLE ST 5426 S SHILDS AVE 559 S LA SALLE ST 5426 S SHILDS AVE 559 S LA SALLE ST 5426 S SHILDS AVE 5518 S LA SALLE ST 5524 S CALUMET AVE 5446 S CALUMET AVE 5446 S CALUMET AVE 5446 S CALUMET AVE 5448 S STATE ST 4446 S CALUMET AVE 5448 S STATE ST 5446 S CALUMET AVE 5448 S PRINCETON AVE 5440 S PRINCETON AVE 5405 S PRINCETON AVE 5405 S PRINCETON AVE | Owned by City | RM-5 RS-3 RM-5 RS-3 RM-5 RM-5 RM-5 RM-5 RM-5 RM-5 RM-5 RM-5 | 3 GRAND BOULEVARD 3 NEW CITY 3 GRAND BOULEVARD 3 FULLER PARK 3 DOUGLAS 3 WASHINGTON PARK 3 GRAND BOULEVARD 4 GRAND BOULEVARD 5 GRAND BOULEVARD 7 GRAND BOULEVARD 8 GRAND BOULEVARD 9 GRAND BOULEVARD 9 GRAND BOULEVARD 1 GRAND BOULEVARD 1 FULLER PARK 1 GRAND BOULEVARD 1 FULLER PARK 2 GRAND BOULEVARD 3 GRAND BOULEVARD 3 GRAND BOULEVARD 4 GRAND BOULEVARD 5 GRAND BOULEVARD 6 GRAND BOULEVARD 7 G | Partially Verified - Unverified | |
| 20-03-200-007-0000 20-09-318-041-0000 20-10-207-022-0000 20-04-443-025-0000 17-34-313-008-0000 20-10-310-011-010000 20-10-202-019-0000 20-10-305-047-0000 20-10-305-047-0000 20-10-305-047-0000 20-10-305-047-0000 20-3141-032-0000 20-3141-032-0000 20-3141-032-0000 20-3141-032-0000 20-312-038-0000 20-312-038-0000 20-312-038-0000 20-312-038-0000 20-31-31-005-0000 20-31-31-005-0000 20-31-31-005-0000 20-31-31-005-0000 20-31-31-005-0000 20-31-31-005-0000 20-31-31-005-0000 20-31-31-005-0000 20-31-31-005-0000 20-31-31-005-0000 20-31-31-005-0000 20-31-31-005-0000 20-31-31-005-0000 20-31-31-005-0000 20-31-31-005-0000 20-31-31-005-0000 20-31-31-005-0000 20-31-31-005-0000 20-31-31-005-0000 20-31-31-005-0000 20-31-31-005-0000 20-31-31-005-0000 20-31-31-005-0000 20-31-31-005-0000 20-31-31-005-0000 20-31-31-005-0000 20-31-31-005-0000 20-31-31-005-0000 20-31-31-005-0000 20-31-31-005-0000 20-31-31-005-0000 20-31-31-005-0000 20-31-31-005-0000 20-31-31-005-0000 20-31-31-005-0000 20-31-31-005-0000 20-31-31-005-0000 20-31-31-005-0000 20-31-31-005-0000 20-31-31-005-0000 20-31-31-005-0000 20-31-31-005-0000 20-31-31-005-0000 20-31-31-005-0000 20-31-31-005-0000 20-31-31-005-0000 20-31-31-005-0000 20-31-31-005-0000 20-31-31-005-0000 20-31-31-005-0000 20-31-31-005-0000 20-31-31-005-0000 20-31-31-005-0000 20-31-31-005-0000 20-31-31-005-0000 20-31-31-005-0000 20-31-31-005-0000 20-31-31-005-0000 20-31-31-005-0000 20-31-31-005-0000 20-31-31-005-0000 20-31-31-005-0000 20-31-31-005-0000 20-31-31-005-0000 20-31-31-005-0000 20-31-31-005-0000 20-31-31-005-0000 20-31-31-005-0000 20-31-31-005-0000 20-31-31-005-0000 20-31-31-005-0000 20-31-31-005-0000 20-31-31-005-0000 20-31-31-005-0000 20-31-31-005-0000 20-31-31-005-0000 20-31-31-005-0000 20-31-31-005-0000 20-31-31-005-0000 20-31-31-005-0000 20-31-31-005-0000 20-31-31-005-0000 20-31-31-005-0000 20-31-31-005-0000000000000000000000000000 | 3923 S DR MARTIN LUTHER KING JR DR 5340 S LOWE AVE 430 E 48TH PL 148 W SWANN ST 3706 S WABASH AVE 5337 S INDIANA AVE 4738 S ST LAWRENCE AVE 4451 S VINCENNES AVE 5465 S WENTWORTH AVE 5246 S CALUMET AVE 3723 S LA SALLE ST 5404 S SHIELDS AVE 4510 S VINCENNES AVE 4516 S S WABASH AVE 4223 S CALUMET AVE 4323 S CALUMET AVE 4409 S CALUMET AVE 4409 S CALUMET AVE 4409 S CALUMET AVE 4510 S VINCENDS AVE 5500 S PRINCETON AVE 4201 S CALUMET AVE 4201 S CALUMET AVE 4305 S WABASH AVE 5500 S PRINCETON AVE 4518 S CHAMPLAIN AVE 4548 S CALUMET AVE 5698 S LA SALLE ST 5699 S LA SALLE ST 5244 S CALUMET AVE 5648 S LA SALLE ST 5234 S CALUMET AVE 5648 S LA SALLE ST 5245 S PRINCETON AVE 4460 S PRINCETON AVE | Owned by City | RM-5 RS-3 RM-5 RS-3 RM-5 RM-5 RM-5 RM-5 RM-5 RM-5 RM-5 RM-5 | 3 GRAND BOULEVARD 3 NEW CITY 3 GRAND BOULEVARD 3 FULLER PARK 3 DOUGLAS 3 WASHINGTON PARK 3 GRAND BOULEVARD 4 GRAND BOULEVARD 5 FULLER PARK 5 GRAND BOULEVARD 6 GRAND BOULEVARD 7 GRAND BOULEVARD | Partially Verified - Partially | |
| 20-03-200-007-0000 20-09-318-041-0000 20-10-207-022-0000 20-04-443-025-0000 17-34-313-008-0000 20-10-311-011-0000 20-10-202-019-0000 20-10-305-047-0000 20-10-305-047-0000 20-10-305-047-0000 20-33-414-032-0000 20-33-414-032-0000 20-33-414-032-0000 20-33-414-032-0000 20-33-414-030-0000 20-33-414-030-0000 20-33-414-030-0000 20-31-33-415-026-0000 20-31-33-415-026-0000 20-31-31-0000 20-31-31-0000 20-31-31-0000 20-31-31-0000 20-31-31-0000 20-31-31-0000 20-31-31-0000 20-31-31-0000 20-31-31-0000 20-31-31-0000 20-31-31-0000 20-31-31-0000 20-31-31-0000 20-31-31-0000 20-31-31-0000 20-31-31-0000 20-31-31-0000 20-31-31-0000 20-31-31-0000 20-31-31-0000 20-31-31-0000 20-31-31-0000 20-31-31-0000 20-31-31-0000 20-31-31-0000 20-31-31-0000 20-31-31-0000 20-31-31-0000 20-31-31-0000 20-31-31-0000 20-31-31-0000 20-31-31-0000 20-31-31-0000 20-31-31-0000 20-31-31-0000 20-31-31-0000 20-31-31-0000 20-31-31-0000 20-31-0000 20-31-0000 20-31-0000 20-31-0000 20-31-0000 20-31-0000 20-31-0000 20-31-0000 20-31-0000 20-31-0000 20-31-0000 20-31-0000 20-31-0000 20-31-0000 20-31-0000 20-31-0000 20-31-00000 20-31-00000 20-31-00000 20-31-00000 20-31-00000 20-31-00000 20-31-00000 20-31-00000 20-31-00000 | 3923 S DR MARTIN LUTHER KING JR DR 5340 S LOWE AVE 430 E 48TH PL 148 W SWANN ST 3706 S WABASH AVE 5337 S INDIANA AVE 4738 S ST LAWRENCE AVE 4451 S VINCENNES AVE 5645 S WENTWORTH AVE 5246 S CALUMET AVE 3723 S LA SALLE ST 5404 S SHIELDS AVE 4510 S VINCENNES AVE 4516 IS INDIANA AVE 521 E OAKWOOD BLVD 3638 S WABASH AVE 4232 S CALUMET AVE 4325 S CALUMET AVE 4325 S CALUMET AVE 4409 S CALUMET AVE 4409 S CALUMET AVE 4409 S CALUMET AVE 5300 S PRINCETON AVE 4510 S WABASH AVE 5300 S PRINCETON AVE 4510 S VARABSH AVE 4548 S CHAMPLAIN AVE 4548 S IN SALLE ST 5426 S SHILDS AVE 559 S LA SALLE ST 5426 S SHILDS AVE 559 S LA SALLE ST 5426 S SHILDS AVE 5518 S LA SALLE ST 5524 S CALUMET AVE 5446 S CALUMET AVE 5446 S CALUMET AVE 5446 S CALUMET AVE 5448 S STATE ST 4446 S CALUMET AVE 5448 S STATE ST 5446 S CALUMET AVE 5448 S PRINCETON AVE 5440 S PRINCETON AVE 5405 S PRINCETON AVE 5405 S PRINCETON AVE | Owned by City | RM-5 RS-3 RM-5 RS-3 RM-5 RM-5 RM-5 RM-5 RM-5 RM-5 RM-5 RM-5 | 3 GRAND BOULEVARD 3 NEW CITY 3 GRAND BOULEVARD 3 FULLER PARK 3 DOUGLAS 3 WASHINGTON PARK 3 GRAND BOULEVARD 4 GRAND BOULEVARD 5 GRAND BOULEVARD 7 GRAND BOULEVARD 8 GRAND BOULEVARD 9 GRAND BOULEVARD 9 GRAND BOULEVARD 1 GRAND BOULEVARD 1 FULLER PARK 1 GRAND BOULEVARD 1 FULLER PARK 2 GRAND BOULEVARD 3 GRAND BOULEVARD 3 GRAND BOULEVARD 4 GRAND BOULEVARD 5 GRAND BOULEVARD 6 GRAND BOULEVARD 7 G | Partially Verified - Unverified | |
| 20-03-200-007-0000 20-09-318-041-0000 20-10-207-022-0000 20-04-443-025-0000 17-34-313-008-0000 20-10-311-011-0000 20-10-302-011-00100 20-10-305-047-0000 20-10-305-047-0000 20-33-414-032-0000 20-33-414-032-0000 20-33-414-032-0000 20-33-414-030-0000 20-33-414-030-0000 20-33-414-030-0000 20-33-11-01000 20-33-21-0000 20-33-11-0000 20-33-21-0000 20-33-311-005-0000 20-33-11-005-0000 20-03-118-018-010-0000 20-03-118-018-010-0000 20-03-118-018-0000 20-03-118-018-0000 20-03-118-018-0000 20-03-118-018-0000 20-03-118-018-0000 20-03-118-018-0000 20-03-118-018-0000 20-03-118-018-0000 20-03-118-018-0000 20-03-118-018-0000 20-03-118-018-0000 20-03-118-018-0000 20-03-118-018-0000 20-03-118-018-0000 20-03-118-018-0000 20-03-118-018-0000 20-03-118-018-0000 20-03-118-018-0000 20-11-10-0000 20-16-204-050-0000 20-16-204-050-0000 20-16-204-050-0000 20-16-204-050-0000 20-03-118-018-0000 20-03-118-018-0000 20-03-118-018-0000 20-03-118-018-0000 20-03-118-018-0000 20-03-118-018-0000 20-03-118-018-0000 20-03-118-048-0000 20-03-118-048-0000 20-03-118-048-0000 20-03-118-048-0000 20-03-118-048-0000 20-03-118-048-0000 20-03-118-048-0000 20-03-118-048-0000 20-03-118-048-0000 20-03-118-048-0000 20-03-118-048-0000 20-03-118-048-0000 20-03-118-048-0000 20-03-118-048-0000 20-03-118-048-0000 20-03-118-048-0000 20-03-118-048-0000 20-03-118-048-0000 20-03-118-048-0000 20-03-118-048-0000 20-03-118-048-0000 20-03-118-048-0000 20-03-118-048-0000 20-03-118-048-0000 20-03-118-048-0000 20-03-118-048-0000 20-03-118-048-0000 20-03-118-048-0000 20-03-118-048-0000 20-03-118-048-0000 20-03-118-048-0000 20-03-118-048-0000 | 3923 S DR MARTIN LUTHER KING JR DR 5340 S LOWE AVE 430 E 48TH PL 148 W SWANN ST 3706 S WABASH AVE 5337 S INDIANA AVE 4738 S ST LAWRENCE AVE 4451 S VINCENNES AVE 5465 S WENTWORTH AVE 5246 S CALUMET AVE 3723 S LA SALLE ST 5404 S SHIELDS AVE 4510 S VINCENNES AVE 4516 S S WABASH AVE 4223 S CALUMET AVE 4323 S CALUMET AVE 4409 S CALUMET AVE 4409 S CALUMET AVE 4409 S CALUMET AVE 4510 S VINCENDS AVE 5500 S PRINCETON AVE 4201 S CALUMET AVE 4201 S CALUMET AVE 4305 S WABASH AVE 5500 S PRINCETON AVE 4518 S CHAMPLAIN AVE 4548 S CALUMET AVE 5698 S LA SALLE ST 5699 S LA SALLE ST 5244 S CALUMET AVE 5648 S LA SALLE ST 5234 S CALUMET AVE 5648 S LA SALLE ST 5245 S PRINCETON AVE 4460 S PRINCETON AVE | Owned by City | RM-5 RS-3 RM-5 RS-3 RM-5 RM-5 RM-5 RM-5 RM-5 RM-5 RM-5 RM-5 | 3 GRAND BOULEVARD 3 NEW CITY 3 GRAND BOULEVARD 3 FULLER PARK 3 DOUGLAS 3 WASHINGTON PARK 3 GRAND BOULEVARD 3 GRAND BOULEVARD 3 GRAND BOULEVARD 3 ENGLEWOOD 3 WASHINGTON PARK 4 ARMOUR SQUARE 5 GRAND BOULEVARD 5 GRAND BOULEVARD 6 GRAND BOULEVARD 7 GRAND BOULEVARD 8 GRAND BOULEVARD 9 GRAND BOULEVARD 9 GRAND BOULEVARD 10 GRAND BOULEVARD 11 GRAND BOULEVARD 12 GRAND BOULEVARD 13 GRAND BOULEVARD 14 GRAND BOULEVARD 15 GRAND BOULEVARD 16 GRAND BOULEVARD 17 GRAND BOULEVARD 18 GRA | Partially Verified - Partially | |
| 20-03-200-007-0000 20-09-318-041-0000 20-10-207-022-0000 20-04-443-025-0000 17-34-313-008-0000 20-10-311-011-0000 20-10-202-019-0000 20-16-204-028-0000 20-16-204-028-0000 20-10-305-047-0000 17-33-415-008-0000 20-09-414-032-0000 20-09-414-032-0000 20-03-314-030-0000 20-03-314-030-0000 20-03-314-030-0000 20-03-314-030-0000 20-03-314-030-0000 20-03-314-030-0000 20-03-314-030-0000 20-03-314-030-0000 20-03-314-030-0000 20-03-314-030-0000 20-03-314-030-0000 20-03-3118-028-0000 20-03-3118-028-0000 20-03-310-0000 20-03-310-0000 20-03-310-0000 20-03-310-0000 20-03-310-0000 20-03-310-0000 20-03-310-0000 20-03-310-0000 20-03-310-0000 20-03-310-0000 20-03-310-0000 20-03-310-0000 20-03-310-0000 20-03-310-0000 20-03-310-0000 20-03-310-0000 20-03-310-0000 20-03-310-0000 20-03-310-0000 20-03-310-0000 20-03-310-0000 20-03-310-0000 20-03-310-0000 20-03-310-0000 20-03-310-0000 20-03-310-0000 20-03-310-0000 20-03-310-0000 20-03-310-0000 20-03-310-0000 20-03-310-0000 20-03-310-0000 20-03-310-0000 20-03-310-0000 20-03-310-0000 20-03-310-0000 20-03-310-0000 20-03-310-0000 20-03-310-0000 20-03-310-0000 20-03-310-0000 20-03-310-0000 20-03-310-0000 20-03-310-0000 20-03-310-0000 20-03-310-0000 20-03-310-0000 20-03-310-0000 20-03-310-0000 20-03-310-0000 20-03-310-0000 20-03-310-0000 20-03-310-0000 20-03-310-0000 20-03-310-0000 20-03-310-0000 20-03-310-0000 20-03-310-0000 20-03-310-0000 20-03-310-0000 20-03-310-0000 20-03-310-0000 20-03-310-0000 20-03-310-0000 20-03-310-00000 20-03-310-0000 20-03-310-0000 20-03-310-0000 20-03-310-0000 20-03-310-0000 20-03-310-0000 20-03-310-0000 20-03-310-0000 20-03-310-0000 20-03-310-0000 20-03-310-0000 20-03-310-0000 20-03-310-0000 20-03-310-0000 20-03-310-0000 20-03-310-0000 20-03-310-00000 20-03-310-0000 20-03-310-0000 20-03-310-0000 20-03-310-0000 20-03-310-0000 20-03-310-0000 20-03-310-0000 20-03-310-0000 20-03-310-0000 20-03-310-0000 20-03-310-0000 20-03-310-0000 20-03-310-0000 20-03-310-0000 20-03-310-0000 20-03-310-0000 20-03-310-00000 20-03-310-0000 20-03-310-0000 20-03-310-0000 20-03-310-0000 20 | 3923 S DR MARTIN LUTHER KING JR DR 5340 S LOWE AVE 430 E 48TH PL 148 W SWANN ST 3706 S WABASH AVE 5337 S INDIANA AVE 4738 S ST LAWRENCE AVE 4451 S VINCENNES AVE 5451 S VINCENNES AVE 5464 S WENTWORTH AVE 5246 S CALUMET AVE 5246 S CALUMET AVE 5246 S CALUMET AVE 5245 C CALUMET AVE 5241 S SHIELDS AVE 4510 S VINCENNES AVE 4511 S SINELDS AVE 4512 S CALUMET AVE 4323 S CALUMET AVE 4324 S CALUMET AVE 4397 S CALUMET AVE 4497 S CALUMET AVE 4497 S CALUMET AVE 4498 S CALUMET AVE 4510 S CALUMET AVE 4510 S CALUMET AVE 4510 S PRINCETON AVE 4510 S CALUMET AVE 4511 S CALUMET AVE 4512 S SHELDS AVE 5500 S LA SALLE ST 5426 S SHELDS AVE 5501 S CALUMET AVE 4512 S CHAMPLAIN AVE 4513 S CHAMPLAIN AVE 4513 S CHAMPLAIN AVE 4514 S CALUMET AVE 4518 S CALUMET AVE 4518 S CALUMET AVE 4518 S CALUMET AVE 4524 S S LA SALLE ST 5659 S LA SALLE ST 5659 S LA SALLE ST 5654 S LA SALLE ST 5524 S CALUMET AVE 5525 S PRINCETON AVE 5405 S PRINCETON AVE | Owned by City | RM-5 RS-3 RM-5 RS-3 RM-5 RM-5 RM-5 RM-5 RM-5 RM-5 RM-5 RM-5 | 3 GRAND BOULEVARD 3 NEW CITY 3 GRAND BOULEVARD 3 FULLER PARK 3 DOUGLAS 3 WASHINGTON PARK 3 GRAND BOULEVARD 3 GRAND BOULEVARD 3 GRAND BOULEVARD 3 ENGLEWOOD 3 WASHINGTON PARK 3 GRAND BOULEVARD 4 GRAND BOULEVARD 5 GRAND BOULEVARD 6 GRAND BOULEVARD 7 ENGLEWOOD 7 FULLER PARK 7 FULLER PARK 8 GRAND BOULEVARD 9 GRAND BOULEVARD 9 GRAND BOULEVARD 1 GRAND BOULEVARD 1 GRAND BOULEVARD 1 GRAND BOULEVARD 2 GRAND BOULEVARD 3 GRAND BOULEVARD 3 GRAND BOULEVARD 4 GRAND BOULEVARD 5 GRAND BOULEVARD 5 GRAND BOULEVARD 6 GRAND BOULEVARD 7 GRAND BOULEVARD 7 GRAND BOULEVARD 8 GRAND BOULEVARD 9 GRAND BOULEVA | Partially Verified - Partially | |

| 20-03-418-022-0000 20-03-418-023-0000 | | | | | | |
|---------------------------------------------------------------------------------------------------------------------------------------------------------------------------------------------------------------------------------------------------------------------------------------------------------------------------------------------------------------------------------------------------------------------------------------------------------------------------------------------------------------------------------------------------------------------------------------------------------------------------------------------------------------------------------------------------------------------------------------------------------------------------------------------------------------------------------------------------------------------------------------------------------------------------------------------------|--------------------------------------------------------------------------------------------------------------------------------------------------------------------------------------------------------------------------------------------------------------------------------------------------------------------------------------------------------------------------------------------------------------------------------------------------------------------------------------------------------------------------------------------------------------------------------------------------------------------------------------------------------------------------------------------------------------------------------------------------------------------------------------------------------------------------------------------------------------------------------------------------------------------------------------------------------------------------------------|---------------------------------------------------------------------------------------------------------------------------------------------------------------------------------------------------------------------------------------------------------------------------------------------------------------------------------------------------------------------------------------------------------------------------------------------------------------------------------------------------------------------------------------------------------------------------------------------------------------------------------------------------------------------------------------------------------------------------------------------------------------------------------------------------------------------------------------------------------------------------------------------------------------------------------------------------------------------------------------------------------------------------------------------------------------------------------------------------------------------------------------------------------------------------------------------|------------------------------------------------------------------------------------------------------------------------------|-------------------------------------------------------------------------------------------------------------------------------------------------------------------------------------------------------------------------------------------------------------------------------------------------------------------------------------------------------------------------------------------------------------------------------------------------------------------------------------------------------------------------------------------------------------------------------------------------------------------------------------------------------------------------------------------------------------------------------------------------------------------------------------------------------------------------------------------------------------------------------------------------------------------------------------------------------------------------------------------------------------------------------------------------------------------------------------------------------------------------------------------------------------------------------------------------------------------------------------------------------------------------------------------------------------------------------------------------------------------------------------------------------------------------------------------------------------------------------------------------------------------------------------------------------------------------------------------------------------------------------------------------------------------------------------------------------------------------------------------------------------------------------------------------------------------------------------------------------------------------------------------------------------------------------------------------------------------------------------------------------------------------------------------------------------------------------------------------------------------------------|----------------------------------------------------------------------------------------------------------------------------------------------------------------------------------------------------------------------------------------------------------------------------------------------------------------------------------------------------------------------------------------------------------------------------------------------------------------------------------------------------------------------------------------------------------------------------------------------------------------------------------------------------------------------------------------------------------------------------------------------------------------------------------------------------------------------------------------------------------------------------------------------------------------------------------------------------------------------------------------------------------------------------------------------------------------------------------------------------------------------------------------------------------------------------------------------------------------------------------------------------------------------------------------------------------------------------------------------------------------------------------------------------------------------------------------------------------------------------------------------------------------------------------------------------------------------------------------------------------------------------------------|-----------------------|
| | 4533 S ST LAWRENCE AVE | Owned by City - | RT-4 | 3 GRAND BOULEVARD | Partially Verified - | _ |
| | 4535 S ST LAWRENCE AVE | Owned by City - | RT-4 | 3 GRAND BOULEVARD | Partially Verified - | _ |
| 20-03-407-014-0000 | 440 E 45TH ST | Owned by City - | RM-5 | 3 GRAND BOULEVARD | Partially Verified - | _ |
| 20-09-310-016-0000 | 5237 S UNION AVE | Owned by City - | RS-3 | 3 NEW CITY | Unverified - | _ |
| 20-09-303-019-0000 | 5137 S LOWE AVE | Owned by City - | RS-3 | 3 NEW CITY | Partially Verified - | _ |
| 20-10-200-017-0000 | 432 E 48TH ST | Owned by City - | RM-5 | 3 GRAND BOULEVARD | Partially Verified - | _ |
| 20-15-103-014-0000 | 225 E GARFIELD BLVD | Owned by City - | B1-2 | 3 WASHINGTON PARK | Unverified - | _ |
| 20-03-116-011-0000 | 4100 S CALUMET AVE | Owned by City - | RM-5 | 3 GRAND BOULEVARD | Partially Verified - | _ |
| 20-10-306-027-0000 | 5227 S CALUMET AVE | Owned by City - | RM-5 | 3 WASHINGTON PARK | Partially Verified - | _ |
| 20-16-204-020-0000 | 5625 S WENTWORTH AVE | Owned by City - | B3-1 | 3 ENGLEWOOD | Unverified - | |
| 20-09-414-030-0000 | 5400 S SHIELDS AVE | Owned by City - | RS-3 | 3 FULLER PARK | Unverified - | |
| 20-03-304-044-0000 | 4314 S CALUMET AVE | Owned by City - | RM-5 | 3 GRAND BOULEVARD | Partially Verified - | _ |
| 20-09-202-018-0000 | 4729 S PRINCETON AVE | Owned by City - | RS-3 | 3 FULLER PARK | Unverified - | _ |
| 20-16-206-077-0000 | 5634 S LAFAYETTE AVE | Owned by City - | RS-3 | 3 WASHINGTON PARK | Partially Verified - | _ |
| 20-10-122-013-0000 | 5020 S CALUMET AVE | Owned by City - | RM-5 | 3 GRAND BOULEVARD | Partially Verified - | |
| 20-10-314-016-0000 | 5412 S PRAIRIE AVE | Owned by City - | RM-5 | 3 WASHINGTON PARK | Partially Verified - | |
| 20-09-318-027-0000 | 5306 S LOWE AVE | Owned by City - | RS-3 | 3 NEW CITY | Unverified - | |
| 17-34-318-010-0000 | 3725 S GILES AVE | Owned by City - | RM-5 | 3 DOUGLAS | Partially Verified - | |
| 17-34-309-051-0000 | 3665 S INDIANA AVE | Owned by City - | RM-5 | 3 DOUGLAS | Partially Verified - | _ |
| 20-10-310-003-0000 | 5317 S MICHIGAN AVE | Owned by City - | RM-5 | 3 WASHINGTON PARK | Partially Verified - | _ |
| 20-09-201-072-0000 | 322 W 48TH PL | Owned by City - | RS-3 | 3 FULLER PARK | Partially Verified - | _ |
| 20-15-312-041-0000 | 3117 S STATE ST | Owned by City - | PD 1 | 3 DOUGLAS | Partially Verified - | _ |
| 20-10-302-009-0000 | 5147 S MICHIGAN AVE | Owned by City - | RM-5 | 3 WASHINGTON PARK | Partially Verified - | _ |
| 20-16-204-060-0000 | 5646 S LA SALLE ST | Owned by City - | B3-1 | 3 ENGLEWOOD | Unverified - | - |
| 17-34-321-018-0000 | 21 E 38TH ST | Owned by City - | C1-3 | 3 DOUGLAS | Unverified - | _ |
| 20-10-122-015-0000 | 5034 S CALUMET AVE | Owned by City - | RM-5 | 3 GRAND BOULEVARD | Partially Verified - | _ |
| 17-34-310-075-0000 | 3562 S GILES AVE | Owned by City - | RM-5 | 3 DOUGLAS | Partially Verified - | _ |
| 17-34-321-006-0000 | 3823 S STATE ST | Owned by City - | C1-3 | 3 DOUGLAS | Partially Verified - | _ |
| 20-10-305-024-0000 | 5161 S PRAIRIE AVE | Owned by City - | RM-5 | 3 WASHINGTON PARK | Partially Verified - | _ |
| 20-09-302-013-0000 | 5133 S UNION AVE | Owned by City - | RS-3 | 3 NEW CITY | Partially Verified - | _ |
| 20-10-304-050-0000 | 5252 S PRAIRIE AVE | Owned by City - | RM-5 | 3 WASHINGTON PARK | Partially Verified - | _ |
| 20-10-312-017-0000 | 306 E 54TH ST | Owned by City - | RM-5 | 3 WASHINGTON PARK | Partially Verified - | _ |
| 20-09-417-068-0000 | 5428 S WELLS ST | Owned by City - | RS-3 | 3 FULLER PARK | Partially Verified - | _ |
| 20-09-416-032-0000 | 5335 S SHIELDS AVE | Owned by City - | RS-3 | 3 FULLER PARK | Partially Verified - | _ |
| 17-34-323-014-0000 | 3805 S MICHIGAN AVE | Owned by City - | C1-3 | 3 DOUGLAS | Partially Verified - | _ |
| 20-10-305-041-0000 | 5230 S CALUMET AVE | Owned by City - | RM-5 | 3 WASHINGTON PARK | Partially Verified - | _ |
| 17-34-321-007-0000 | 3825 S STATE ST | Owned by City - | C1-3 | 3 DOUGLAS | Partially Verified - | - |
| 17-34-313-003-0000 | 3709 S STATE ST | Owned by City - | C1-3 | 3 DOUGLAS | Unverified - | _ |
| 20-03-108-015-0000 | 4006 S INDIANA AVE | Owned by City - | RM-5 | 3 GRAND BOULEVARD | Partially Verified - | _ |
| 20-09-401-023-0000 | 5158 S PRINCETON AVE | Owned by City - | RS-3 | 3 FULLER PARK | Unverified - | _ |
| 20-09-402-010-0000 | 5149 S PRINCETON AVE | Owned by City - | RS-3 | 3 FULLER PARK | Unverified - | - |
| 17-34-318-013-0000 | 3731 S GILES AVE | Owned by City - | RM-5 | 3 DOUGLAS | Partially Verified - | - |
| 20-10-123-013-0000 | 5035 S CALUMET AVE | Owned by City - | RM-5 | 3 GRAND BOULEVARD | Partially Verified - | - |
| 17-34-306-025-0000 | 35 E 36TH PL | Owned by City - | RM-5 | 3 DOUGLAS | Unverified - | - |
| 20-09-310-011-0000 | 5227 S UNION AVE | Owned by City - | RS-3 | 3 NEW CITY | Unverified - | - |
| 20-09-201-018-0000 | 4731 S SHIELDS AVE | Owned by City - | RS-3 | 3 FULLER PARK | Partially Verified - | - |
| 20-04-446-011-0000 | 150 W SWANN ST | Owned by City - | RS-3 | 3 FULLER PARK | Partially Verified - | - |
| 20-10-116-014-0000 | 4953 S PRAIRIE AVE | Owned by City - | RM-5 | 3 GRAND BOULEVARD | Partially Verified - | - |
| 20-16-206-013-0000 | 5521 S PERRY AVE | Owned by City - | RS-3 | 3 WASHINGTON PARK | Partially Verified - | - |
| 20-09-302-030-0000 | 5114 S LOWE AVE | Owned by City - | RS-3 | 3 NEW CITY | Unverified - | - |
| 17-34-306-036-0000 | 3662 S WABASH AVE | Owned by City - | RM-5 | 3 DOUGLAS | Unverified - | - |
| 20-09-318-004-0000 | 5307 S UNION AVE | Owned by City - | RS-3 | 3 NEW CITY | Unverified - | - |
| 20-09-303-015-0000 | 5129 S LOWE AVE | Owned by City - | RS-3 | 3 NEW CITY | Partially Verified - | - |
| 20-03-107-016-0000 | 4032 S MICHIGAN AVE | Owned by City - | B3-2 | 3 GRAND BOULEVARD | Partially Verified - | - |
| 20-03-220-023-0000 | 426 E 42ND PL | Owned by City - | RM-5 | 3 GRAND BOULEVARD | Partially Verified - | - |
| 20-10-306-009-0000 | 5137 S CALUMET AVE | Owned by City - | RM-5 | 3 WASHINGTON PARK | Partially Verified - | - |
| 20-10-200-016-0000 | 430 E 48TH ST | Owned by City - | RM-5 | 3 GRAND BOULEVARD | Partially Verified - | - |
| 20-09-414-046-0000 | 5434 S SHIELDS AVE | Owned by City - | RS-3 | 3 FULLER PARK | Partially Verified - | - |
| 20-16-205-002-0000 | 5527 S LA SALLE ST | Owned by City - | RS-3 | 3 ENGLEWOOD | Unverified - | - |
| 17-34-318-009-0000 | 3723 S GILES AVE | Owned by City - | RM-5 | 3 DOUGLAS | Partially Verified - | - |
| | 4343 S PRAIRIE AVE | Owned by City - | RM-5 | 3 GRAND BOULEVARD | Partially Verified - | - |
| 20-03-304-019-0000 | 1051 0 0011055011 1115 | | | | | |
| 20-09-212-031-0000 | 4951 S PRINCETON AVE | Owned by City - | RS-3 | 3 FULLER PARK | Unverified - | - |
| 20-09-212-031-0000 17-34-318-012-0000 | 3729 S GILES AVE | Owned by City - | RM-5 | 3 DOUGLAS | Partially Verified - | - |
| 20-09-212-031-0000 17-34-318-012-0000 20-03-422-022-0000 | 3729 S GILES AVE 4640 S VINCENNES AVE | Owned by City - Owned by City - | RM-5 RM-5 | 3 DOUGLAS 3 GRAND BOULEVARD | Partially Verified - Partially Verified - | - - - |
| 20-09-212-031-0000 17-34-318-012-0000 20-03-422-022-0000 17-34-322-042-0000 | 3729 S GILES AVE 4640 S VINCENNES AVE 3840 S MICHIGAN AVE | Owned by City - Owned by City - Owned by City - | RM-5 RM-5 C1-3 | 3 DOUGLAS 3 GRAND BOULEVARD 3 DOUGLAS | Partially Verified - Partially Verified - Unverified - | - - - |
| 20-09-212-031-0000 17-34-318-012-0000 20-03-422-022-0000 17-34-322-042-0000 20-16-200-036-0000 | 3729 S GILES AVE 4640 S VINCENNES AVE 3840 S MICHIGAN AVE 5560 S SHIELDS AVE | Owned by City - Owned by City - Owned by City - Owned by City - | RM-5 RM-5 C1-3 RS-3 | 3 DOUGLAS 3 GRAND BOULEVARD 3 DOUGLAS 3 ENGLEWOOD | Partially Verified - Partially Verified - Unverified - Partially Verified - | - - - - |
| 20-09-212-031-0000 17-34-318-012-0000 20-03-422-022-0000 17-34-322-042-0000 20-16-200-036-0000 20-10-306-008-0000 | 3729 S GILES AVE 4640 S VINCENNES AVE 3840 S MICHIGAN AVE 5560 S SHIELDS AVE 5135 S CALUMET AVE | Owned by City - | RM-5 RM-5 C1-3 RS-3 RM-5 | 3 DOUGLAS 3 GRAND BOULEVARD 3 DOUGLAS 3 ENGLEWOOD 3 WASHINGTON PARK | Partially Verified - Partially Verified - Unverified - Partially Verified - Partially Verified - | - - - - - |
| 20-09-212-031-0000 17-34-318-012-0000 20-03-422-022-0000 17-34-322-042-0000 20-16-200-036-0000 20-10-306-0080-0000 20-09-201-023-0000 | 3729 S GILES AVE 4640 S VINCENNES AVE 3840 S MICHIGAN AVE 5560 S SHIELDS AVE 5135 S CALUMET AVE 4742 S PRINCETON AVE | Owned by City - | RM-5 RM-5 C1-3 RS-3 RM-5 RS-3 | 3 DOUGLAS 3 GRAND BOULEVARD 3 DOUGLAS 3 ENGLEWOOD 3 WASHINGTON PARK 3 FULLER PARK | Partially Verified - Partially Verified - Unverified - Partially Verified - Partially Verified - Partially Verified - | - - - - - |
| 20-09-212-031-0000 17-34-318-012-0000 20-03-422-022-0000 17-34-322-042-0000 20-16-200-036-0000 20-10-306-008-0000 20-09-201-023-0000 20-03-305-003-0000 | 3729 S GILES AVE 4640 S VINCENNES AVE 3840 S MICHIGAN AVE 5560 S SHIELDS AVE 5135 S CALUMET AVE 4742 S PRINCETON AVE 4317 S CALUMET AVE | Owned by City - | RM-5 RM-5 C1-3 RS-3 RM-5 RS-3 RM-5 | 3 DOUGLAS 3 GRAND BOULEVARD 3 DOUGLAS 3 ENGLEWOOD 3 WASHINGTON PARK 3 FULLER PARK 3 GRAND BOULEVARD | Partially Verified - Partially Verified - Unverified - Partially Verified - Partially Verified - Partially Verified - Partially Verified - | - |
| 20-09-212-031-0000 17-34-318-012-0000 20-03-422-022-0000 17-34-322-042-0000 20-16-200-036-0000 20-10-306-008-0000 20-09-201-023-0000 20-03-305-003-0000 20-03-102-016-0000 | 3729 S GILES AVE 4640 S VINCENNES AVE 3840 S MICHIGAN AVE 5560 S SHIELDS AVE 5135 S CALUMET AVE 4742 S PRINCETON AVE 4317 S CALUMET AVE 3928 S INDIANA AVE | Owned by City - | RM-5 RM-5 C1-3 RS-3 RM-5 RS-3 RM-5 RM-5 | 3 DOUGLAS 3 GRAND BOULEVARD 3 DOUGLAS 3 ENGLEWOOD 3 WASHINGTON PARK 3 FULLER PARK 3 GRAND BOULEVARD 3 GRAND BOULEVARD | Partially Verified - Partially Verified - Unverified - Partially Verified - | - |
| 20-09-212-031-0000 17-34-318-012-0000 20-03-422-022-0000 17-34-322-042-0000 20-16-200-036-0000 20-10-306-008-0000 20-09-201-023-0000 20-03-305-003-0000 20-03-102-016-0000 20-09-401-004-0000 | 3729 S GILES AVE 4640 S VINCENNES AVE 3840 S MICHIGAN AVE 5560 S SHIELDS AVE 5135 S CALUMET AVE 4742 S PRINCETON AVE 4317 S CALUMET AVE 3128 S INDIANA AVE 319 W 515T PL | Owned by City | RM-5 RM-5 C1-3 RS-3 RM-5 RS-3 RM-5 RM-5 | 3 DOUGLAS 3 GRAND BOULEVARD 3 DOUGLAS 3 ENGLEWOOD 3 WASHINGTON PARK 3 FULLER PARK 3 GRAND BOULEVARD 3 GRAND BOULEVARD 3 FULLER PARK | Partially Verified - Partially Verified - Unverified - Partially Verified - | - |
| 20-09-212-031-0000 17-34-318-012-0000 20-03-422-022-0000 17-34-322-042-0000 20-16-200-036-0000 20-10-306-008-0000 20-03-305-003-0000 20-03-305-003-0000 20-03-102-016-0000 20-09-401-004-0000 20-09-401-004-0000 20-09-212-032-0000 | 3729 S GILES AVE 4640 S VINCENNES AVE 3840 S MICHIGAN AVE 5560 S SHIELDS AVE 5135 S CALUMET AVE 4742 S PRINCETON AVE 4317 S CALUMET AVE 3928 S INDIANA AVE 319 W 51ST PL 4953 S PRINCETON AVE | Owned by City - | RM-5 RM-5 C1-3 RS-3 RM-5 RS-3 RM-5 RM-5 RS-3 RS-3 | 3 DOUGLAS 3 GRAND BOULEVARD 3 DOUGLAS 3 ENGLEWOOD 3 WASHINGTON PARK 3 FULLER PARK 3 GRAND BOULEVARD 3 GRAND BOULEVARD 3 FULLER PARK 3 FULLER PARK | Partially Verified - Partially Verified - Unverified - Partially Verified - Unverified - Unverified - | - |
| 20-09-212-031-0000 17-34-318-012-0000 20-03-422-022-0000 17-34-322-042-0000 20-16-200-036-0000 20-09-201-023-0000 20-09-201-023-0000 20-03-102-016-0000 20-09-401-004-0000 20-09-212-032-0000 20-09-211-049-0000 | 3729 S GILES AVE 4640 S VINCENNES AVE 3840 S MICHIGAN AVE 5560 S SHIELDS AVE 5135 S CALUMET AVE 4742 S PRINCETON AVE 4317 S CALUMET AVE 3928 S INDIANA AVE 319 W 515T PL 4953 S PRINCETON AVE 4950 S PRINCETON AVE | Owned by City | RM-5 RM-5 C1-3 RS-3 RM-5 RS-3 RM-5 RM-5 RS-3 RS-3 | 3 DOUGLAS 3 GRAND BOULEVARD 3 DOUGLAS 3 ENGLEWOOD 3 WASHINGTON PARK 3 FULLER PARK 3 GRAND BOULEVARD 3 GRAND BOULEVARD 3 FULLER PARK 3 FULLER PARK 3 FULLER PARK | Partially Verified - Partially Verified - Unverified - Partially Verified - Unverified - Unverified - Unverified - | - |
| 20-09-212-031-0000 17-34-318-012-0000 20-03-422-022-0000 17-34-322-042-0000 20-16-200-036-0000 20-09-201-023-0000 20-03-305-003-0000 20-03-102-016-0000 20-09-212-032-0000 20-09-212-032-0000 20-09-212-032-0000 20-09-211-049-0000 20-10-301-046-0000 | 3729 S GILES AVE 4640 S VINCENNES AVE 3840 S MICHIGAN AVE 5560 S SHIELDS AVE 5135 S CALUMET AVE 4742 S PRINCETON AVE 4317 S CALUMET AVE 3928 S INDIANA AVE 319 W 515T PL 4953 S PRINCETON AVE 4950 S PRINCETON AVE 5158 S MICHIGAN AVE | Owned by City | RM-5 RM-5 C1-3 RS-3 RM-5 RS-3 RM-5 RM-5 RS-3 RS-3 RS-3 RS-3 | 3 DOUGLAS 3 GRAND BOULEVARD 3 DOUGLAS 3 ENGLEWOOD 3 WASHINGTON PARK 3 FULLER PARK 3 GRAND BOULEVARD 3 GRAND BOULEVARD 3 FULLER PARK 3 WASHINGTON PARK | Partially Verified - Partially Verified - Unverified - Partially Verified - Unverified - Unverified - Unverified - Partially Verified - Partially Verified - Unverified - Partially Verified - | - |
| 20-09-212-031-0000 17-34-318-012-0000 20-03-422-022-0000 17-34-322-042-0000 20-16-200-036-0000 20-13-06-008-0000 20-03-305-003-0000 20-03-102-016-0000 20-03-102-016-0000 20-09-211-049-0000 20-09-211-049-0000 20-09-316-016-0000 20-03-316-016-0000 | 3729 S GILES AVE 4640 S VINCENNES AVE 4640 S VINCENNES AVE 4640 S VINCENNES AVE 5560 S SHIELDS AVE 5135 S CALUMET AVE 4742 S PRINCETON AVE 4317 S CALUMET AVE 4328 S INDIANA AVE 319 W 5137 P L 4953 S PRINCETON AVE 4950 S PRINCETON AVE 4950 S PRINCETON AVE 4950 S PRINCETON AVE 45518 S MICHIGAN AVE 4502 S CALUMET AVE | Owned by City | RM-5 RM-5 C1-3 RS-3 RM-5 RS-3 RM-5 RM-5 RS-3 RS-3 RS-3 RM-5 RM-5 | 3 DOUGLAS 3 GRAND BOULEVARD 3 DOUGLAS 3 ENGLEWOOD 3 WASHINGTON PARK 3 FULLER PARK 3 GRAND BOULEVARD 3 GRAND BOULEVARD 3 FULLER PARK 3 FULLER PARK 3 FULLER PARK 3 WASHINGTON PARK 3 GRAND BOULEVARD | Partially Verified - Partially Verified - Unverified - Partially Verified - Unverified - Unverified - Unverified - Unverified - Partially Verified - | - |
| 20-09-212-031-0000 17-34-318-012-0000 17-34-318-012-0000 17-34-322-042-0000 20-16-200-036-0000 20-09-201-023-0000 20-09-201-023-0000 20-09-401-004-0000 20-09-212-032-0000 20-09-211-049-0000 20-10-301-046-0000 20-10-301-046-0000 20-09-316-016-0000 17-34-318-014-0000 | 3729 S GILES AVE 4640 S VINCENNES AVE 3840 S MICHIGAN AVE 5560 S SHIELDS AVE 5135 S CALUMET AVE 4742 S PRINCETON AVE 4317 S CALUMET AVE 3928 S INDIANA AVE 319 W 51ST PL 4953 S PRINCETON AVE 4950 S PRINCETON AVE 5158 S MICHIGAN AVE 4502 S CALUMET AVE 3733 S GILES AVE | Owned by City | RM-5 RM-5 C1-3 RS-3 RM-5 RM-5 RM-5 RM-5 RS-3 RS-3 RM-5 RM-5 RM-5 | 3 DOUGLAS 3 GRAND BOULEVARD 3 DOUGLAS 3 ENGLEWOOD 3 WASHINGTON PARK 3 FULLER PARK 3 GRAND BOULEVARD 3 GRAND BOULEVARD 3 FULLER PARK 3 FULLER PARK 3 FULLER PARK 3 WASHINGTON PARK 3 GRAND BOULEVARD 3 GRAND BOULEVARD | Partially Verified - Partially Verified - Unverified - Partially Verified - Unverified - Unverified - Partially Verified - | - |
| 20-09-212-031-0000 17-34-318-012-0000 20-03-422-022-0000 17-34-322-042-0000 20-16-200-036-0000 20-09-201-023-0000 20-03-305-003-0000 20-09-210-030-0000 20-09-212-032-0000 20-09-212-032-0000 20-09-316-010-0000 20-09-316-010-0000 20-09-316-016-0000 20-09-316-016-0000 20-03-316-016-0000 20-03-316-016-0000 20-03-109-03-0000 | 3729 S GILES AVE 4640 S VINCENNES AVE 3840 S MICHIGAN AVE 5560 S SHIELDS AVE 5135 S CALUMET AVE 4742 S PRINCETON AVE 4317 S CALUMET AVE 3928 S INDIANA AVE 319 W 515T PL 4953 S PRINCETON AVE 4950 S PRINCETON AVE 4502 S CALUMET AVE 4502 S CALUMET AVE 4502 S CALUMET AVE 4503 S GILES AVE 4015 S INDIANA AVE | Owned by City | RM-5 RM-5 C1-3 RS-3 RM-5 RS-3 RM-5 RS-3 RS-3 RM-5 RM-5 RM-5 RM-5 RM-5 | 3 DOUGLAS 3 GRAND BOULEVARD 3 DOUGLAS 3 ENGLEWOOD 3 WASHINGTON PARK 3 FULLER PARK 3 GRAND BOULEVARD 3 GRAND BOULEVARD 3 FULLER PARK 3 FULLER PARK 4 FULLER PARK 5 FULLER PARK 5 GRAND BOULEVARD 6 GRAND BOULEVARD 7 DOUGLAS | Partially Verified - Partially Verified - Unverified - Partially Verified - Unverified - Unverified - Unverified - Partially Verified - Unverified - Unverified - | - |
| 20-09-212-031-0000 17-34-318-012-0000 20-03-422-022-0000 17-34-322-042-0000 20-16-200-036-0000 20-03-0000 20-03-05-003-0000 20-03-102-016-0000 20-03-102-016-0000 20-09-211-049-0000 20-09-211-049-0000 20-09-316-010-0000 20-03-316-016-0000 17-34-318-014-0000 20-03-109-003-0000 20-03-109-003-0000 | 3729 S GILES AVE 4640 S VINCENNES AVE 4640 S VINCENNES AVE 4640 S VINCENNES AVE 5560 S SHIELDS AVE 5185 S CALUMET AVE 4742 S PRINCETON AVE 4317 S CALUMET AVE 43217 S CALUMET AVE 4328 S INDIANA AVE 319 W 5157 PL 4953 S PRINCETON AVE 4950 S PRINCETON AVE 5158 S MICHIGAN AVE 4502 S CALUMET AVE 3733 S GILES AVE 4015 S INDIANA AVE 5341 S PRAIRIE AVE | Owned by City | RM-5 RM-5 C1-3 RS-3 RM-5 RM-5 RM-5 RS-3 RS-3 RS-3 RM-5 RM-5 RM-5 RM-5 | 3 DOUGLAS 3 GRAND BOULEVARD 3 DOUGLAS 3 ENGLEWOOD 3 WASHINGTON PARK 3 FULLER PARK 3 GRAND BOULEVARD 3 GRAND BOULEVARD 3 FULLER PARK 3 FULLER PARK 3 FULLER PARK 3 FULLER PARK 3 GRAND BOULEVARD 3 WASHINGTON PARK 3 GRAND BOULEVARD 3 DOUGLAS 3 GRAND BOULEVARD 3 WASHINGTON PARK | Partially Verified - Partially Verified - Unverified - Partially Verified - Unverified - Unverified - Partially Verified - | - |
| 20-09-212-031-0000 17-34-318-012-0000 20-03-422-022-0000 17-34-322-042-0000 20-16-200-036-0000 20-09-201-023-0000 20-09-201-023-0000 20-09-401-004-0000 20-09-212-032-0000 20-09-211-049-0000 20-10-301-046-0000 20-10-301-046-0000 20-10-318-014-0000 20-10-312-013-0000 20-10-312-013-0000 20-10-312-013-0000 20-10-312-013-0000 20-03-109-003-0000 20-03-109-003-0000 20-03-09-0000 | 3729 S GILES AVE 4640 S VINCENNES AVE 3840 S MICHIGAN AVE 5560 S SHIELDS AVE 5135 S CALUMET AVE 4742 S PRINCETON AVE 4317 S CALUMET AVE 3928 S INDIANA AVE 319 W 51ST PL 4953 S PRINCETON AVE 4950 S PRINCETON AVE 4950 S PRINCETON AVE 5158 S MICHIGAN AVE 4502 S CALUMET AVE 3733 S GILES AVE 4015 S INDIANA AVE 5311 S PRAIRIE AVE 4314 S VERNON AVE | Owned by City | RM-5 RM-5 C1-3 RS-3 RM-5 RM-5 RM-5 RS-3 RS-3 RM-5 RM-5 RM-5 RM-5 RM-5 RM-5 | 3 DOUGLAS 3 GRAND BOULEVARD 3 DOUGLAS 3 ENGLEWOOD 3 WASHINGTON PARK 3 FULLER PARK 3 GRAND BOULEVARD 3 FAND BOULEVARD 3 FULLER PARK 3 FULLER PARK 3 FULLER PARK 3 WASHINGTON PARK 3 GRAND BOULEVARD 3 DOUGLAS 3 GRAND BOULEVARD 3 DOUGLAS 3 WASHINGTON PARK 3 GRAND BOULEVARD 3 WASHINGTON PARK 3 WASHINGTON PARK 3 GRAND BOULEVARD 3 WASHINGTON PARK 3 GRAND BOULEVARD | Partially Verified - Unverified - Unverified - Partially Verified - | |
| 20-09-212-031-0000 17-34-318-012-0000 20-03-422-022-0000 17-34-322-042-0000 20-16-200-036-0000 20-09-201-023-0000 20-03-305-003-0000 20-09-201-03-0000 20-09-212-032-0000 20-09-212-032-0000 20-09-316-010-0000 20-09-316-010-0000 20-03-316-016-0000 20-03-316-016-0000 20-03-316-016-0000 20-03-109-03-0000 20-10-312-013-0000 20-10-312-013-0000 20-10-312-013-0000 20-10-207-023-0000 | 3729 S GILES AVE 4640 S VINCENNES AVE 3840 S MICHIGAN AVE 5560 S SHIELDS AVE 5135 S CALUMET AVE 4742 S PRINCETON AVE 4317 S CALUMET AVE 3928 S INDIANA AVE 319 W 515T PL 4953 S PRINCETON AVE 4950 S PRINCETON AVE 5158 S MICHIGAN AVE 5158 S MICHIGAN AVE 5450 S CALUMET AVE 4502 S CALUMET AVE 4502 S CALUMET AVE 4503 S GILES AVE 4015 S INDIANA AVE 5341 S PRAIRIE AVE 4314 S VERNON AVE 5609 S LAFAYETTE AVE | Owned by City | RM-5 RM-5 C1-3 RS-3 RM-5 RS-3 RM-5 RS-3 RS-3 RM-5 RM-5 RM-5 RM-5 RM-5 RM-5 RM-5 | 3 DOUGLAS 3 GRAND BOULEVARD 3 DOUGLAS 3 ENGLEWOOD 3 WASHINGTON PARK 3 FULLER PARK 3 GRAND BOULEVARD 3 GRAND BOULEVARD 3 FULLER PARK 4 FULLER PARK 5 FULLER PARK 5 FULLER PARK 6 WASHINGTON PARK 7 GRAND BOULEVARD 7 DOUGLAS 8 GRAND BOULEVARD 9 GRAND BOULEVARD 9 GRAND BOULEVARD 1 WASHINGTON PARK 1 GRAND BOULEVARD 1 WASHINGTON PARK 2 GRAND BOULEVARD 3 WASHINGTON PARK 3 GRAND BOULEVARD 3 WASHINGTON PARK | Partially Verified - Partially Verified - Unverified - Partially Verified - Unverified - Unverified - Partially Verified - | - |
| 20-09-212-031-0000 17-34-318-012-0000 17-34-318-012-0000 20-03-422-022-0000 17-34-322-042-0000 20-16-200-036-0000 20-09-201-023-0000 20-03-102-016-0000 20-09-401-004-0000 20-09-211-032-0000 20-09-211-049-0000 20-103-105-016-0000 17-34-318-014-0000 17-34-318-014-0000 20-03-3109-003-0000 20-03-3109-003-0000 20-03-400-021-0000 20-03-400-021-0000 20-03-400-021-0000 20-03-400-021-0000 20-03-400-021-0000 20-03-400-021-0000 20-03-400-021-0000 | 3729 S GILES AVE 4640 S VINCENNES AVE 4640 S VINCENNES AVE 4640 S VINCENNES AVE 5560 S SHIELDS AVE 5135 S CALUMET AVE 4742 S PRINCETON AVE 4317 S CALUMET AVE 4317 S CALUMET AVE 4318 S INDIANA AVE 319 W 5157 PL 4953 S PRINCETON AVE 4950 S PRINCETON AVE 4950 S PRINCETON AVE 5158 S MICHIGAN AVE 4502 S CALUMET AVE 3733 S GILES AVE 4015 S INDIANA AVE 5341 S PRAIRIE AVE 4314 S VERNON AVE 5609 S LAFAYETTE AVE 631 E 45TH ST | Owned by City | RM-5 RM-5 RM-5 RS-3 RS-3 RM-5 RM-5 RM-5 RS-3 RS-3 RM-5 RM-5 RM-5 RM-5 RM-5 RM-5 RM-5 RM-5 | 3 DOUGLAS 3 GRAND BOULEVARD 3 DOUGLAS 3 ENGLEWOOD 3 WASHINGTON PARK 3 FULLER PARK 3 GRAND BOULEVARD 3 GRAND BOULEVARD 3 FULLER PARK 3 FULLER PARK 3 FULLER PARK 3 FULLER PARK 3 GRAND BOULEVARD 3 DOUGLAS 5 GRAND BOULEVARD 3 WASHINGTON PARK 3 GRAND BOULEVARD | Partially Verified - Partially Verified - Unverified - Partially Verified - Unverified - Unverified - Partially Verified - | - |
| 20-09-212-031-0000 17-34-318-012-0000 17-34-318-012-0000 20-13-22-042-0000 20-13-20-42-0000 20-13-20-20-0000 20-09-201-023-0000 20-09-201-023-0000 20-09-212-032-0000 20-09-212-032-0000 20-09-211-049-0000 20-10-301-046-0000 20-10-311-041-0000 20-10-311-041-0000 20-10-311-041-0000 20-10-311-041-0000 20-10-311-041-0000 20-10-312-013-0000 20-10-312-013-0000 20-10-207-023-0000 20-10-301-0000 20-10-111-012-00000 20-10-111-012-00000 | 3729 S GILES AVE 4640 S VINCENNES AVE 4640 S VINCENNES AVE 4640 S SHIELDS AVE 5560 S SHIELDS AVE 5135 S CALUMET AVE 4742 S PRINCETON AVE 4317 S CALUMET AVE 319 W 51ST PL 4953 S PRINCETON AVE 4950 S PRINCETON AVE 4950 S PRINCETON AVE 4502 S CALUMET AVE 4502 S CALUMET AVE 4502 S CALUMET AVE 4502 S CALUMET AVE 4503 S SINCES AVE 4015 S INDIANA AVE 5418 S MICHIGAN AVE 5418 S WERNON AVE 5609 S LAFAVETTE AVE 5611 E 45TH ST 4837 S CALUMET AVE | Owned by City | RM-5 RM-5 RM-5 RS-3 RM-5 RS-3 RM-5 RS-3 RM-5 RS-3 RS-3 RM-5 RM-5 RM-5 RM-5 RM-5 RM-5 RM-5 RM-5 | 3 DOUGLAS 3 GRAND BOULEVARD 3 DOUGLAS 3 ENGLEWOOD 3 WASHINGTON PARK 3 FULLER PARK 3 GRAND BOULEVARD 3 FAND BOULEVARD 3 FULLER PARK 3 GRAND BOULEVARD 3 DOUGLAS 3 GRAND BOULEVARD 3 DOUGLAS 3 GRAND BOULEVARD 3 WASHINGTON PARK 3 GRAND BOULEVARD 3 GRAND BOULEVARD 3 GRAND BOULEVARD 3 GRAND BOULEVARD | Partially Verified - | - |
| 20-09-212-031-0000 17-34-318-012-0000 17-34-318-012-0000 20-03-422-022-0000 17-34-322-042-0000 20-16-200-036-0000 20-09-201-023-0000 20-03-102-016-0000 20-09-401-004-0000 20-09-211-032-0000 20-09-211-049-0000 20-103-105-016-0000 17-34-318-014-0000 17-34-318-014-0000 20-03-3109-003-0000 20-03-3109-003-0000 20-03-400-021-0000 20-03-400-021-0000 20-03-400-021-0000 20-03-400-021-0000 20-03-400-021-0000 20-03-400-021-0000 20-03-400-021-0000 | 3729 S GILES AVE 4640 S VINCENNES AVE 4640 S VINCENNES AVE 4640 S VINCENNES AVE 5560 S SHIELDS AVE 5135 S CALUMET AVE 4742 S PRINCETON AVE 4317 S CALUMET AVE 4317 S CALUMET AVE 4318 S INDIANA AVE 319 W 5157 PL 4953 S PRINCETON AVE 4950 S PRINCETON AVE 4950 S PRINCETON AVE 5158 S MICHIGAN AVE 4502 S CALUMET AVE 3733 S GILES AVE 4015 S INDIANA AVE 5341 S PRAIRIE AVE 4314 S VERNON AVE 5609 S LAFAYETTE AVE 631 E 45TH ST | Owned by City | RM-5 RM-5 RM-5 RS-3 RS-3 RM-5 RM-5 RM-5 RS-3 RS-3 RM-5 RM-5 RM-5 RM-5 RM-5 RM-5 RM-5 RM-5 | 3 DOUGLAS 3 GRAND BOULEVARD 3 DOUGLAS 3 ENGLEWOOD 3 WASHINGTON PARK 3 FULLER PARK 3 GRAND BOULEVARD 3 GRAND BOULEVARD 3 FULLER PARK 3 FULLER PARK 3 FULLER PARK 3 FULLER PARK 3 GRAND BOULEVARD 3 DOUGLAS 5 GRAND BOULEVARD 3 WASHINGTON PARK 3 GRAND BOULEVARD | Partially Verified - Partially Verified - Unverified - Partially Verified - Unverified - Unverified - Partially Verified - | - |
| 20-09-212-031-0000 17-34-318-012-0000 17-34-318-012-0000 20-13-22-022-0000 17-34-322-042-0000 20-16-200-036-0000 20-09-201-023-0000 20-09-301-003-0000 20-09-401-004-0000 20-09-211-049-0000 20-10-301-046-0000 17-34-318-014-0000 17-34-318-014-0000 20-03-316-0000 20-03-316-0000 20-03-316-0000 20-03-316-0000 20-03-316-0000 20-03-316-0000 20-03-310-0000 20-03-310-0000 20-03-310-0000 20-03-310-0000 20-03-310-0000 20-03-310-0000 20-03-310-0000 20-03-310-0000 20-03-310-0000 20-03-310-0000 20-03-310-0000 20-03-310-0000 20-03-310-0000 20-03-310-0000 20-03-310-0000 20-03-310-0000 | 3729 S GILES AVE 4640 S VINCENNES AVE 4640 S VINCENNES AVE 4640 S VINCENNES AVE 5560 S SHIELDS AVE 5135 S CALUMET AVE 4742 S PRINCETON AVE 4317 S CALUMET AVE 4317 S CALUMET AVE 4318 S PRINCETON AVE 4950 S PRINCETON AVE 4950 S PRINCETON AVE 4950 S PRINCETON AVE 4502 S CALUMET AVE 4733 S GILES AVE 4015 S INDIANA AVE 5341 S PRAIRIE AVE 4314 S VERNON AVE 5361 E 45TH ST 4837 S CALUMET AVE 4739 S PRAIRIE AVE 4413 S VABASH AVE | Owned by City | RM-5 RM-5 RM-5 RS-3 RS-3 RM-5 RS-3 RM-5 RM-5 RS-3 RS-3 RM-5 RM-5 RM-5 RM-5 RM-5 RM-5 RM-5 RM-5 | 3 DOUGLAS 3 GRAND BOULEVARD 3 DOUGLAS 3 ENGLEWOOD 3 WASHINGTON PARK 3 FULLER PARK 3 GRAND BOULEVARD 3 GRAND BOULEVARD 3 FULLER PARK 3 GRAND BOULEVARD 3 WASHINGTON PARK 3 GRAND BOULEVARD | Partially Verified - Partially Verified - Unverified - Partially Verified - Unverified - Unverified - Partially Verified - | - |
| 20-09-212-031-0000 17-34-318-012-0000 20-03-422-022-0000 17-34-322-042-0000 20-16-200-036-0000 20-19-201-023-0000 20-03-305-003-0000 20-03-102-016-0000 20-09-212-032-0000 20-09-211-049-0000 20-03-106-0000 20-03-106-0000 20-03-106-0000 20-03-109-03-0000 20-10-312-013-0000 20-10-312-013-0000 20-10-312-013-0000 20-10-312-013-0000 20-10-314-012-0000 20-10-111-029-0000 20-10-111-029-0000 20-10-111-029-0000 20-10-111-029-0000 | 3729 S GILES AVE 4640 S VINCENNES AVE 3840 S MICHIGAN AVE 5560 S SHIELDS AVE 5135 S CALUMET AVE 4742 S PRINCETON AVE 4317 S CALUMET AVE 3928 S INDIANA AVE 319 W 515T PL 4953 S PRINCETON AVE 4950 S PRINCETON AVE 4950 S PRINCETON AVE 5158 S MICHIGAN AVE 530 S CALUMET AVE 4502 S CALUMET AVE 3733 S GILES AVE 4015 S INDIANA AVE 5341 S PRAIRIE AVE 631 E 45TH ST 4837 S CALUMET AVE 4739 S PRAIRIE AVE 4739 S PRAIRIE AVE | Owned by City | RM-5 RM-5 RM-5 RM-5 RS-3 RM-5 RS-3 RM-5 RS-3 RS-3 RS-3 RS-3 RS-3 RS-3 RM-5 RM-5 RM-5 RM-5 RM-5 RM-5 RM-5 RM-5 | 3 DOUGLAS 3 GRAND BOULEVARD 3 DOUGLAS 3 ENGLEWOOD 3 WASHINGTON PARK 3 FULLER PARK 3 GRAND BOULEVARD 3 FULLER PARK 3 GRAND BOULEVARD 3 DOUGLAS 5 GRAND BOULEVARD 3 WASHINGTON PARK 4 GRAND BOULEVARD 5 WASHINGTON PARK 5 GRAND BOULEVARD 6 WASHINGTON PARK 7 GRAND BOULEVARD 7 GRAND BOULEVARD 8 WASHINGTON PARK 9 GRAND BOULEVARD 9 GRAND BOULEVARD 1 GRAND BOULEVARD | Partially Verified - Partially Verified - Unverified - Partially Verified - Unverified - Unverified - Partially Verified - | - |
| 20-09-212-031-0000 17-34-318-012-0000 20-03-422-022-0000 17-34-322-042-0000 20-16-200-036-0000 20-09-201-023-0000 20-09-201-023-0000 20-09-401-004-0000 20-09-211-049-0000 20-09-211-049-0000 20-10-301-046-0000 20-10-301-046-0000 20-10-316-016-0000 17-34-318-014-0000 20-03-316-016-0000 20-03-316-016-0000 20-03-418-012-0000 20-03-418-012-0000 20-10-111-029-0000 20-10-110-029-0000 20-10-110-029-0000 20-10-110-029-0000 20-10-110-03-00000 20-10-110-03-00000 20-10-307-007-00000 20-10-307-007-00000 20-10-307-007-00000 21-33-306-028-00000 21-33-306-028-00000 21-33-306-028-00000 | 3729 S GILES AVE 4640 S VINCENNES AVE 3840 S MICHIGAN AVE 5560 S SHIELDS AVE 5135 S CALUMET AVE 4742 S PRINCETON AVE 4317 S CALUMET AVE 3132 S INDIANA AVE 313 W 51ST PL 4953 S PRINCETON AVE 4950 S PRINCETON AVE 4950 S PRINCETON AVE 4502 S CALUMET AVE 4750 S CALUMET AVE 4502 S CALUMET AVE 4503 S CALUMET AVE 4503 S CALUMET AVE 5341 S PRAIRIE AVE 4314 S VERNON AVE 5609 S LAFAVETTE AVE 631E 4 STH ST 4837 S CALUMET AVE 4739 S PRAIRIE AVE 4739 S PRAIRIE AVE 4739 S PRAIRIE AVE 4739 S PRAIRIE AVE | Owned by City | RM-5 RM-5 RM-5 RM-5 RS-3 RM-5 RS-3 RM-5 RS-3 RS-3 RS-3 RS-3 RM-5 RM-5 RM-5 RM-5 RM-5 RM-5 RM-5 RM-5 | 3 DOUGLAS 3 GRAND BOULEVARD 3 DOUGLAS 3 ENGLEWOOD 3 WASHINGTON PARK 3 GRAND BOULEVARD 3 GRAND BOULEVARD 3 FULLER PARK 3 WASHINGTON PARK 3 GRAND BOULEVARD 3 OUGLAS 3 GRAND BOULEVARD 3 WASHINGTON PARK 4 GRAND BOULEVARD 3 WASHINGTON PARK 5 GRAND BOULEVARD 6 GRAND BOULEVARD 7 GRAND BOULEVARD | Partially Verified - Unverified - Partially Verified - | - |
| 20-09-212-031-0000 17-34-318-012-0000 17-34-318-012-0000 20-03-422-022-0000 17-34-322-042-0000 20-16-200-036-0000 20-09-201-023-0000 20-03-305-003-0000 20-09-201-03-0000 20-09-212-032-0000 20-09-211-049-0000 20-09-211-049-0000 20-10-301-046-0000 20-03-316-016-0000 20-03-316-016-0000 20-03-109-003-0000 20-10-312-013-0000 20-10-312-013-0000 20-10-312-013-0000 20-03-418-012-0000 20-10-104-008-0000 20-03-307-007-0000 21-34-34-36-028-0000 20-03-340-012-015-0000 | 3729 S GILES AVE 4640 S VINCENNES AVE 4640 S VINCENNES AVE 4640 S VINCENNES AVE 5560 S SHIELDS AVE 5135 S CALUMET AVE 4742 S PRINCETON AVE 4317 S CALUMET AVE 3928 S INDIANA AVE 319 W 515T PL 4953 S PRINCETON AVE 4950 S PRINCETON AVE 4950 S PRINCETON AVE 4502 S CALUMET AVE 3733 S GILES AVE 4015 S INDIANA AVE 5341 S PRAIRIE AVE 4314 S VERNON AVE 5341 S PRAIRIE AVE 631 E 45TH ST 4837 S CALUMET AVE 4739 S PRAIRIE AVE 4413 S WABASH AVE 4413 S WABASH AVE 4642 S WABASH AVE 3642 S WABASH AVE | Owned by City | RM-5 RM-5 RM-5 RM-5 RS-3 RM-5 RS-3 RM-5 RS-3 RM-5 RS-3 RS-3 RM-5 RM-5 RM-5 RM-5 RM-5 RM-5 RM-5 RM-5 | 3 DOUGLAS 3 GRAND BOULEVARD 3 DOUGLAS 3 ENGLEWOOD 3 WASHINGTON PARK 3 FULLER PARK 3 GRAND BOULEVARD 3 FULLER PARK 3 GRAND BOULEVARD 3 WASHINGTON PARK 4 GRAND BOULEVARD 5 WASHINGTON PARK 6 GRAND BOULEVARD 7 WASHINGTON PARK 7 GRAND BOULEVARD 8 WASHINGTON PARK 9 GRAND BOULEVARD 9 GRAND BOULEVARD 1 GRAND BOULEVARD 1 GRAND BOULEVARD 1 GRAND BOULEVARD 2 GRAND BOULEVARD 3 GRAND BOULEVARD 3 GRAND BOULEVARD 3 GRAND BOULEVARD 4 GRAND BOULEVARD 5 GRAND BOULEVARD 5 GRAND BOULEVARD 6 GRAND BOULEVARD 7 GRAND BOULEVARD | Partially Verified - Partially Verified - Unverified - Partially Verified - Unverified - Unverified - Partially Verified - | - |
| 20-9-212-031-0000 17-34-318-012-0000 17-34-318-012-0000 20-13-22-022-0000 17-34-322-042-0000 20-16-200-036-0000 20-09-201-023-0000 20-09-301-020-0000 20-09-401-004-0000 20-09-211-049-0000 20-09-211-049-0000 20-10-301-046-0000 17-34-318-014-0000 20-03-316-016-0000 17-34-318-014-0000 20-03-316-016-0000 20-03-316-016-0000 20-03-316-016-0000 20-03-316-016-0000 20-03-3109-003-0000 20-10-101-0000 20-10-101-0000 20-10-11-029-0000 20-10-114-029-0000 20-10-114-029-0000 20-10-114-029-0000 20-03-307-007-0000 17-34-306-028-0000 20-03-102-015-0000 20-03-102-015-0000 | 3729 S GILES AVE 4640 S VINCENNES AVE 4640 S VINCENNES AVE 4640 S VINCENNES AVE 5560 S SHIELDS AVE 5135 S CALUMET AVE 4742 S PRINCETON AVE 4317 S CALUMET AVE 3928 S INDIANA AVE 319 W 5157 PL 4953 S PRINCETON AVE 4950 S PRINCETON AVE 4950 S PRINCETON AVE 4502 S CALUMET AVE 3733 S GILES AVE 4015 S INDIANA AVE 5341 S PRAIRIE AVE 4314 S VERNON AVE 5361 E 45TH ST 4837 S CALUMET AVE 4314 S VERNON AVE 631 E 45TH ST 4837 S CALUMET AVE 4413 S WABASH AVE 4642 S WABASH AVE 4642 S WABASH AVE 3642 S WABASH AVE 3621 S INDIANA AVE | Owned by City | RM-5 RM-5 RM-5 RS-3 RS-3 RM-5 RM-5 RM-5 RS-3 RS-3 RM-5 RM-5 RM-5 RM-5 RM-5 RM-5 RM-5 RM-5 | 3 DOUGLAS 3 GRAND BOULEVARD 3 DOUGLAS 3 ENGLEWOOD 3 WASHINGTON PARK 3 FULLER PARK 3 GRAND BOULEVARD 3 GRAND BOULEVARD 3 FULLER PARK 3 GRAND BOULEVARD 3 WASHINGTON PARK 3 GRAND BOULEVARD 3 WASHINGTON PARK 3 GRAND BOULEVARD 3 WASHINGTON PARK 3 GRAND BOULEVARD | Partially Verified - Partially Verified - Unverified - Partially Verified - Unverified - Partially Verified - | - |
| 20-09-212-031-0000 17-34-318-012-0000 20-03-422-022-0000 17-34-322-042-0000 20-16-200-036-0000 20-09-201-023-0000 20-09-201-023-0000 20-09-401-004-0000 20-09-401-004-0000 20-09-211-049-0000 20-10-301-046-0000 20-03-316-016-0000 17-34-318-014-0000 20-03-316-016-0000 20-03-316-016-0000 20-03-316-016-0000 20-03-316-016-0000 20-03-409-003-0000 20-10-112-013-0000 20-03-409-003-0000 20-03-409-003-0000 20-03-408-012-0000 20-10-110-029-0000 20-10-110-029-0000 20-10-104-008-0000 20-03-402-015-0000 20-03-102-015-0000 20-03-102-015-0000 20-03-102-015-0000 20-03-102-015-0000 20-03-102-015-0000 20-03-102-015-0000 | 3729 S GILES AVE 4640 S VINCENNES AVE 4640 S VINCENNES AVE 4640 S SHIELDS AVE 5560 S SHIELDS AVE 5135 S CALUMET AVE 4742 S PRINCETON AVE 4317 S CALUMET AVE 3928 S INDIANA AVE 319 W 515T PL 4953 S PRINCETON AVE 4950 S PRINCETON AVE 4950 S PRINCETON AVE 4502 S CALUMET AVE 4502 S CALUMET AVE 4502 S CALUMET AVE 4503 S CALUMET AVE 4503 S CALUMET AVE 4504 S CALUMET AVE 4505 S INDIANA AVE 5609 S LAFAYETTE AVE 631 E 45TH ST 4837 S CALUMET AVE 4739 S PRAIRIE AVE 4413 S WABASH AVE 3926 S INDIANA AVE 5021 S PRAIRIE AVE 5255 S INDIANA AVE | Owned by City | RM-5 RM-5 RM-5 RM-5 RS-3 RM-5 RS-3 RM-5 RS-3 RS-3 RS-3 RM-5 RM-5 RM-5 RM-5 RM-5 RM-5 RM-5 RM-5 | 3 DOUGLAS 3 GRAND BOULEVARD 3 DOUGLAS 3 ENGLEWOOD 3 WASHINGTON PARK 3 FULLER PARK 3 GRAND BOULEVARD 3 GRAND BOULEVARD 3 FULLER PARK 3 GRAND BOULEVARD 3 WASHINGTON PARK 3 GRAND BOULEVARD 3 WASHINGTON PARK 3 GRAND BOULEVARD 3 WASHINGTON PARK 3 GRAND BOULEVARD | Partially Verified - Unverified - Partially Verified - | - |
| 20-09-212-031-0000 17-34-318-012-0000 17-34-318-012-0000 20-03-422-022-0000 17-34-322-042-0000 20-16-200-036-0000 20-09-201-023-0000 20-03-305-003-0000 20-09-212-032-0000 20-09-212-032-0000 20-09-212-032-0000 20-09-212-032-0000 20-09-212-032-0000 20-03-109-0000 20-10-301-046-0000 20-03-109-003-0000 20-10-312-013-0000 20-10-312-013-0000 20-10-312-013-0000 20-10-312-013-0000 20-10-312-013-0000 20-10-312-013-0000 20-10-104-008-0000 20-10-104-008-0000 20-10-104-008-0000 20-10-104-008-0000 20-10-122-004-0000 20-09-310-002-00000 20-09-310-002-00000 20-09-310-002-00000 | 3729 S GILES AVE 4640 S VINCENNES AVE 4640 S VINCENNES AVE 4640 S VINCENNES AVE 5560 S SHIELDS AVE 5135 S CALUMET AVE 4742 S PRINCETON AVE 4317 S CALUMET AVE 3928 S INDIANA AVE 319 W 515T PL 4953 S PRINCETON AVE 4950 S PRINCETON AVE 4950 S PRINCETON AVE 5158 S MICHIGAN AVE 5361 S GILES AVE 4502 S CALUMET AVE 3733 S GILES AVE 4501 S FARIRIE AVE 4314 S VERNON AVE 5609 S LAFAYETTE AVE 631 E 45TH ST 4837 S CALUMET AVE 4739 S PRAIRIE AVE 4413 S WABASH AVE 4413 S WABASH AVE 4612 S WABASH AVE 5021 S PRAIRIE AVE | Owned by City | RM-5 RM-5 RM-5 RM-5 RM-5 RM-5 RM-5 RM-5 | 3 DOUGLAS 3 GRAND BOULEVARD 3 DOUGLAS 3 ENGLEWOOD 3 WASHINGTON PARK 3 FULLER PARK 3 GRAND BOULEVARD 3 FULLER PARK 3 GRAND BOULEVARD 3 DOUGLAS 5 GRAND BOULEVARD 3 WASHINGTON PARK 4 GRAND BOULEVARD 5 GRAND BOULEVARD 6 GRAND BOULEVARD 7 GRAND BOULEVARD 8 GRAND BOULEVARD 9 GRAND BOULEVARD 9 GRAND BOULEVARD 10 GRAND BOULEVARD 11 GRAND BOULEVARD 12 GRAND BOULEVARD 13 GRAND BOULEVARD 13 GRAND BOULEVARD 14 GRAND BOULEVARD 15 GRAND BOULEVARD 16 GRAND BOULEVARD 17 GRAND BOULEVARD 18 GRAND BOULEVARD | Partially Verified - | - |
| 20-9-212-031-0000 17-34-318-012-0000 17-34-318-012-0000 20-03-422-022-0000 20-16-200-036-0000 20-09-201-023-0000 20-09-201-023-0000 20-09-401-004-0000 20-09-401-004-0000 20-09-211-049-0000 20-10-301-046-0000 20-10-301-046-0000 20-03-316-016-0000 17-34-318-014-0000 20-03-316-016-0000 20-03-310-0109-0000 20-10-111-029-0000 20-10-111-029-0000 20-10-111-029-0000 20-10-112-0000 20-10-112-0000 20-10-112-0000 20-10-112-0000 20-10-112-0000 20-10-112-0000 20-10-112-0000 20-10-112-0000 20-10-112-0000 20-10-112-00000 20-10-112-00000 20-10-112-00000 20-10-112-00000 20-10-112-000000 20-10-112-000000 20-10-112-00000000 20-10-112-0000000000 | 3729 S GILES AVE 4640 S VINCENNES AVE 4640 S VINCENNES AVE 4640 S VINCENNES AVE 5560 S SHIELDS AVE 5135 S CALUMET AVE 4742 S PRINCETON AVE 4317 S CALUMET AVE 3928 S INDIANA AVE 319 W 515T PL 4953 S PRINCETON AVE 4950 S PRINCETON AVE 4500 S CALUMET AVE 4502 S CALUMET AVE 4502 S CALUMET AVE 4502 S CALUMET AVE 4504 S CALUMET AVE 4513 S MICHIGAN AVE 5341 S PRAIRIE AVE 4314 S VERNON AVE 5341 S PRAIRIE AVE 4314 S VERNON AVE 5609 S LAFAYETTE AVE 631 E 45TH ST 4837 S CALUMET AVE 4413 S WABASH AVE 4413 S WABASH AVE 4413 S WABASH AVE 5021 S PRAIRIE AVE 5255 S UNION AVE 5021 S PRAIRIE AVE 5255 S UNION AVE 5021 S CALUMET AVE 5019 S CALUMET AVE | Owned by City | RM-5 RM-5 RM-5 RS-3 RS-3 RM-5 RM-5 RM-5 RM-5 RM-5 RM-5 RM-5 RM-5 | 3 DOUGLAS 3 GRAND BOULEVARD 3 DOUGLAS 3 ENGLEWOOD 3 WASHINGTON PARK 3 FULLER PARK 3 GRAND BOULEVARD 3 GRAND BOULEVARD 3 FULLER PARK 3 GRAND BOULEVARD 3 WASHINGTON PARK 3 GRAND BOULEVARD 3 WASHINGTON PARK 3 GRAND BOULEVARD 3 WASHINGTON PARK 3 GRAND BOULEVARD 3 RAND BOULEVARD | Partially Verified - Partially Verified - Unverified - Partially Verified - Unverified - Partially Verified - | - |
| 20-9-212-031-0000 17-34-318-012-0000 17-34-318-012-0000 20-03-422-022-0000 17-34-322-042-0000 20-16-200-036-0000 20-09-201-023-0000 20-09-201-023-0000 20-09-212-032-0000 20-09-212-032-0000 20-09-211-049-0000 20-10-301-046-0000 20-10-301-046-0000 20-03-316-016-0000 17-34-318-014-0000 20-03-316-016-0000 20-03-3109-003-0000 20-10-011-029-0000 20-10-111-029-0000 20-10-111-029-0000 20-10-111-029-0000 20-10-112-0000 20-03-3109-010-0000 20-03-3109-010-012-0000 20-03-3109-010-012-0000 20-03-3109-010-010-0000 20-03-3109-010-010-0000 20-03-3109-010-0000 20-03-3109-010-0000 20-03-3109-010-0000 20-03-3109-010-0000 20-03-3109-010-0000 20-03-3109-010-0000 20-03-3109-010-0000 20-03-3109-0000 20-03-3109-00000 20-03-3108-010-0000 20-03-3108-010-0000 20-03-3108-010-0000 20-03-3108-010-0000 20-03-3108-010-0000 20-03-3108-010-0000 20-03-3108-010-0000 20-03-3108-010-0000 | 3729 S GILES AVE 4640 S VINCENNES AVE 4640 S VINCENNES AVE 4640 S VINCENNES AVE 5560 S SHIELDS AVE 5135 S CALUMET AVE 4742 S PRINCETON AVE 4317 S CALUMET AVE 319 W 51ST PL 4953 S PRINCETON AVE 4950 S PRINCETON AVE 4950 S PRINCETON AVE 4950 S PRINCETON AVE 4501 S A MICHIGAN AVE 4502 S CALUMET AVE 4502 S CALUMET AVE 4502 S CALUMET AVE 4503 S PRINCETON AVE 4503 S FORLETON AVE 5188 S MICHIGAN AVE 5341 S PRAIRIE AVE 4314 S VERNON AVE 5609 S LAFAVETTE AVE 6331 E 45TH ST 4837 S CALUMET AVE 4739 S PRAIRIE AVE 4739 S PRAIRIE AVE 4739 S PRAIRIE AVE 4739 S PRAIRIE AVE 5609 S INDIANA AVE 5001 S PRAIRIE AVE 5255 S UNION AVE 5215 S CALUMET AVE 4558 S CHAMPLAIN AVE 4558 S CHAMPLAIN AVE 5616 S LA SALLE ST 5633 S PRERY AVE | Owned by City | RM-5 RM-5 RM-5 RM-5 RM-5 RM-5 RM-5 RM-5 | 3 DOUGLAS 3 GRAND BOULEVARD 3 DOUGLAS 3 ENGLEWOOD 3 WASHINGTON PARK 3 FULLER PARK 3 GRAND BOULEVARD 3 GRAND BOULEVARD 3 FULLER PARK 3 GRAND BOULEVARD 3 WASHINGTON PARK 3 GRAND BOULEVARD 3 WASHINGTON PARK 3 GRAND BOULEVARD 3 WASHINGTON PARK 3 GRAND BOULEVARD 4 GRAND BOULEVARD 5 GRAND BOULEVARD 5 GRAND BOULEVARD 6 GRAND BOULEVARD 7 GRAND BOULEVARD 7 GRAND BOULEVARD 8 GRAND BOULEVARD 9 GRAND BOULEVARD | Partially Verified - | - |
| 20-09-212-031-0000 17-34-318-012-0000 17-34-318-012-0000 20-16-200-036-0000 20-16-200-036-0000 20-09-201-023-0000 20-09-201-023-0000 20-09-212-032-0000 20-09-212-032-0000 20-09-211-049-0000 20-09-211-049-0000 20-09-211-049-0000 20-10-310-0000 20-10-310-0000 20-10-310-0000 20-10-312-013-0000 20-10-312-013-0000 20-10-312-013-0000 20-10-312-013-0000 20-10-312-013-0000 20-10-312-013-0000 20-10-112-020-0000 20-10-110-029-0000 20-10-110-029-0000 20-10-110-029-0000 20-10-112-0000 20-10-112-0000 20-10-112-0000 20-10-112-0000 20-10-112-0000 20-10-112-0000 20-10-112-0000 20-10-112-0000 20-10-112-0000 20-10-112-0000 20-10-112-0000 20-10-112-0000 20-10-112-0000 20-10-112-0000 20-10-112-0000 20-10-112-00000 20-10-112-0000 20-10-102-0000 20-10-102-0000 20-10-102-0000 20-10-102-0000 20-10-102-0000 20-10-102-0000 20-10-102-0000 20-10-102-0000 20-10-102-0000 20-10-102-0000 20-10-10000 | 3729 S GILES AVE 4640 S VINCENNES AVE 4640 S VINCENNES AVE 4640 S VINCENNES AVE 5560 S SHIELDS AVE 5135 S CALUMET AVE 4742 S PRINCETON AVE 4317 S CALUMET AVE 3928 S INDIANA AVE 319 W 515T PL 4953 S PRINCETON AVE 4950 S PRINCETON AVE 4950 S PRINCETON AVE 4950 S PRINCETON AVE 4502 S CALUMET AVE 4502 S CALUMET AVE 4502 S CALUMET AVE 4503 S CALUMET AVE 4503 S CALUMET AVE 4504 S CALUMET AVE 4504 S CALUMET AVE 4504 S CALUMET AVE 4505 S INDIANA AVE 5609 S LAFAYETTE AVE 631 E 45TH ST 4337 S CALUMET AVE 4739 S PRAIRIE AVE 4413 S WABASH AVE 3926 S INDIANA AVE 5021 S PRAIRIE AVE 5255 S UNION AVE 5221 S UNION AVE 5221 S UNION AVE 5233 S PERRY AVE 54533 S CALUMET AVE | Owned by City | RM-5 RM-5 RM-5 RM-5 RM-5 RM-5 RM-5 RM-5 | 3 DOUGLAS 3 GRAND BOULEVARD 3 DOUGLAS 3 ENGLEWOOD 3 WASHINGTON PARK 3 FULLER PARK 3 GRAND BOULEVARD 3 FULLER PARK 4 FULLER PARK 5 FULLER PARK 6 FULLER PARK 6 FULLER PARK 7 FULLER PARK 8 WASHINGTON PARK 9 GRAND BOULEVARD 9 WASHINGTON PARK 9 GRAND BOULEVARD 10 WASHINGTON PARK 10 GRAND BOULEVARD 11 GRAND BOULEVARD 12 GRAND BOULEVARD 13 GRAND BOULEVARD 14 GRAND BOULEVARD 15 GRAND BOULEVARD 16 GRAND BOULEVARD 17 GRAND BOULEVARD 18 GRAND BOULEVARD 18 GRAND BOULEVARD 19 GRAND BOULEVARD 19 GRAND BOULEVARD 19 GRAND BOULEVARD 20 GRAND BOULEVARD 3 GRAND BOULEVARD 4 GRAND BOULEVARD 5 GRAND BOULEVARD 5 GRAND BOULEVARD 6 GRAND BOULEVARD 7 GRAND BOULEVARD | Partially Verified - Unverified - Partially Verified - | - |
| 20-09-212-031-0000 17-34-318-012-0000 17-34-318-012-0000 20-03-422-022-0000 17-34-322-042-0000 20-16-200-036-0000 20-09-201-023-0000 20-09-201-023-0000 20-09-401-004-0000 20-09-401-004-0000 20-09-211-049-0000 20-10-301-046-0000 17-34-318-014-0000 17-34-318-014-0000 20-03-316-016-0000 17-34-318-014-0000 20-03-310-003-0000 20-03-109-003-0000 20-03-109-003-0000 20-03-109-003-0000 20-03-109-003-0000 20-03-109-003-0000 20-03-109-003-0000 20-03-109-003-0000 20-03-109-003-0000 20-03-109-0000 20-03-109-0000 20-03-109-0000 20-03-109-0000 20-03-109-0000 20-03-109-0000 20-03-109-0000 20-03-109-0000 20-03-109-0000 20-03-109-0000 20-03-109-00000 20-03-109-00000 20-03-109-00000 20-03-109-00000 20-03-109-00000 20-03-109-00000000 20-03-109-0000000000000000000000000000000 | 3729 S GILES AVE 4640 S VINCENNES AVE 4640 S VINCENNES AVE 4640 S VINCENNES AVE 5560 S SHIELDS AVE 5135 S CALUMET AVE 4317 S CALUMET AVE 4317 S CALUMET AVE 3928 S INDIANA AVE 319 W 515T PL 4953 S PRINCETON AVE 4950 S PRINCETON AVE 4500 S CALUMET AVE 4502 S CALUMET AVE 4502 S CALUMET AVE 4502 S CALUMET AVE 4502 S CALUMET AVE 4503 S GILES AVE 4015 S INDIANA AVE 5341 S PRAIRIE AVE 4314 S VERNON AVE 5609 S LAFAYETTE AVE 631 E 45TH ST 4837 S CALUMET AVE 4413 S WABASH AVE 4413 S WABASH AVE 4612 S WABASH AVE 5021 S PRAIRIE AVE 5021 S PRAIRIE AVE 5021 S PRAIRIE AVE 5021 S PRAIRIE AVE 5021 S CALUMET AVE 5031 S PRAIRIE AVE 5032 S PRAIRIE AVE 5032 S PRAIRIE AVE 5033 S PRAIRIE AVE 5034 S PRAIRIE AVE 5035 S PRAIRIE AVE 5035 S PRAIRIE AVE 5035 S PRAIRIE AVE 5035 S CALUMET AVE 5636 S LA SALLE ST 5633 S PERRY AVE 5039 S CALUMET AVE 4407 S CALUMET AVE | Owned by City | RM-5 RM-5 RM-5 RM-5 RM-5 RM-5 RM-5 RM-5 | 3 DOUGLAS 3 GRAND BOULEVARD 3 DOUGLAS 3 ENGLEWOOD 3 WASHINGTON PARK 3 FULLER PARK 3 GRAND BOULEVARD 3 GRAND BOULEVARD 3 FULLER PARK 3 GRAND BOULEVARD 3 WASHINGTON PARK 4 GRAND BOULEVARD 5 WASHINGTON PARK 5 GRAND BOULEVARD 6 GRAND BOULEVARD 7 GRAND BOULEVARD 8 GRAND BOULEVARD 9 GRAND BOULEVARD 9 GRAND BOULEVARD 10 GRAND BOULEVARD 11 GRAND BOULEVARD 12 GRAND BOULEVARD 13 GRAND BOULEVARD 14 GRAND BOULEVARD 15 GRAND BOULEVARD 16 GRAND BOULEVARD 17 GRAND BOULEVARD 18 GRAND BOULEVARD 19 GRAND BOULEVARD 19 GRAND BOULEVARD 20 GRAND BOULEVARD 3 GRAND BOULEVARD 4 GRAND BOULEVARD 5 GRAND BOULEVARD 5 GRAND BOULEVARD 6 GRAND BOULEVARD 7 SEMENTIFY OF THE PARK 7 SEMENTIFY | Partially Verified - | - |
| 20-09-212-031-0000 17-34-318-012-0000 17-34-318-012-0000 20-03-422-022-0000 17-34-322-042-0000 20-16-200-036-0000 20-09-201-023-0000 20-09-201-023-0000 20-09-212-032-0000 20-09-212-032-0000 20-09-211-049-0000 20-10-301-046-0000 20-10-301-046-0000 20-03-3109-003-0000 20-103-019-003-0000 20-103-019-003-0000 20-103-019-003-0000 20-103-019-003-0000 20-103-019-003-0000 20-103-019-003-0000 20-103-019-003-0000 20-103-019-003-0000 20-103-019-003-0000 20-103-019-003-0000 20-03-3102-015-0000 20-03-3102-015-0000 20-03-3102-015-0000 20-03-310-005-0000 20-03-310-005-0000 20-03-310-005-0000 20-03-310-005-0000 20-03-310-005-0000 20-03-310-005-0000 20-03-310-005-0000 20-03-310-005-0000 20-03-310-005-0000 20-03-103-005-0000 20-03-005-0000 20-03-0000-0000 20-10-104-00000 20-10-104-00000 20-10-104-00000 20-10-104-00000 20-10-104-00000 20-10-104-00000 20-10-104-00000 | 3729 S GILES AVE 4640 S VINCENNES AVE 4640 S VINCENNES AVE 4640 S VINCENNES AVE 5560 S SHIELDS AVE 5560 S SHIELDS AVE 5135 S CALUMET AVE 4742 S PRINCETON AVE 4317 S CALUMET AVE 3928 S INDIANA AVE 319 W 51ST PL 4953 S PRINCETON AVE 4950 S PRINCETON AVE 4950 S PRINCETON AVE 4950 S PRINCETON AVE 4502 S CALUMET AVE 4502 S CALUMET AVE 4503 S CALUMET AVE 4503 S CALUMET AVE 4314 S VERNON AVE 5341 S PRAIRIE AVE 4314 S VERNON AVE 5609 S LAFAVETTE AVE 631 E 45TH ST 4837 S CALUMET AVE 4739 S PRAIRIE AVE 4413 S WABASH AVE 3926 S INDIANA AVE 5021 S PRAIRIE AVE 5255 S UNION AVE 5212 S UNION AVE 5215 S UNION AVE 5261 S LAFAVETTE 5253 S PRAIRIE AVE 5253 S CALUMET AVE 5253 S CALUMET AVE 5253 S CALUMET AVE 5253 S CALUMET AVE 5253 S PERRY AVE 5219 S CALUMET AVE 5219 S CALUMET AVE | Owned by City | RM-5 RM-5 RM-5 RM-5 RS-3 RM-5 RS-3 RM-5 RS-3 RS-3 RS-3 RS-3 RM-5 RM-5 RM-5 RM-5 RM-5 RM-5 RM-5 RM-5 | 3 DOUGLAS 3 GRAND BOULEVARD 3 DOUGLAS 3 ENGLEWOOD 3 WASHINGTON PARK 3 GRAND BOULEVARD 3 FULLER PARK 3 GRAND BOULEVARD 3 FULLER PARK 3 GRAND BOULEVARD 3 GRAND BOULEVARD 4 GRAND BOULEVARD 5 GRAND BOULEVARD 5 GRAND BOULEVARD 6 GRAND BOULEVARD 7 GRAND BOULEVARD | Partially Verified - | - |
| 20-09-212-031-0000 17-34-318-012-0000 20-03-422-022-0000 17-34-318-012-0000 20-16-200-036-0000 20-16-200-036-0000 20-09-201-023-0000 20-09-201-023-0000 20-09-212-032-0000 20-09-212-032-0000 20-09-211-049-0000 20-09-211-049-0000 20-10-310-010-0000 20-10-316-016-0000 20-03-316-016-0000 20-03-316-016-0000 20-10-312-013-0000 20-10-312-013-0000 20-10-312-013-0000 20-10-312-013-0000 20-10-112-020-0000 20-10-110-020-0000 20-10-110-020-0000 20-10-110-020-0000 20-10-110-020-0000 20-10-112-0000 20-10-112-0000 20-10-112-0000 20-10-112-0000 20-10-112-0000 20-10-112-0000 20-10-112-0000 20-10-112-0000 20-10-112-0000 20-10-104-0000 20-10-104-00000 20-10-104-0000 20-10-104-0000 20-10-104-0000 20-10-104-0000 20-10-104-0000 20-10-104-0000 20-10-104-0000 20-10-105-0000 20-10-105-0000 20-10-105-0000 20-10-30-0000 20-10-30-0000 | 3729 S GILES AVE 4640 S VINCENNES AVE 4640 S VINCENNES AVE 4640 S VINCENNES AVE 5560 S SHIELDS AVE 5135 S CALUMET AVE 4742 S PRINCETON AVE 4317 S CALUMET AVE 3928 S INDIANA AVE 319 W 515T PL 4953 S PRINCETON AVE 4950 S PRINCETON AVE 4950 S PRINCETON AVE 4502 S CALUMET AVE 4502 S CALUMET AVE 4502 S CALUMET AVE 4502 S CALUMET AVE 4503 S INDIANA AVE 5131 S PRAIRIE AVE 4314 S VERNON AVE 5609 S LAFAVETTE AVE 631 E 45TH ST 4373 S CALUMET AVE 4739 S PRAIRIE AVE 4739 S PRAIRIE AVE 4739 S PRAIRIE AVE 4739 S PRAIRIE AVE 5015 S NIDIANA AVE 5021 S PRAIRIE AVE 5021 S PRAIRIE AVE 5021 S PRAIRIE AVE 5031 S CALUMET AVE 5031 S CALUMET AVE 5032 S CALUMET AVE 5033 S PRAIRIE AVE 5035 S CHAMPLAIN AVE 5036 S NIDIANA AVE 5037 S CALUMET AVE 5038 S CHAMPLAIN AVE 5039 S CALUMET AVE 5039 S PERRY AVE 5219 S CALUMET AVE 4407 S CALUMET AVE | Owned by City | RM-5 RM-5 RM-5 RM-5 RM-5 RM-5 RM-5 RM-5 | 3 DOUGLAS 3 GRAND BOULEVARD 3 DOUGLAS 3 ENGLEWOOD 3 WASHINGTON PARK 3 GRAND BOULEVARD 3 GRAND BOULEVARD 3 GRAND BOULEVARD 3 FULLER PARK 4 WASHINGTON PARK 5 GRAND BOULEVARD 6 WASHINGTON PARK 7 GRAND BOULEVARD 7 GRAND BOULEVARD 8 GRAND BOULEVARD 9 GRAND BOULEVARD 9 GRAND BOULEVARD 1 GRAND BOULEVARD 1 GRAND BOULEVARD 1 GRAND BOULEVARD 2 GRAND BOULEVARD 3 GRAND BOULEVARD 4 GRAND BOULEVARD 5 GRAND BOULEVARD 6 GRAND BOULEVARD 7 GRAND BOULEVARD 7 GRAND BOULEVARD 8 GRAND BOULEVARD 9 GRAND BOULEVARD | Partially Verified - Unverified - Partially Verified - | - |
| 20-99-212-031-0000 17-34-318-012-0000 17-34-318-012-0000 20-03-422-022-0000 20-16-200-036-0000 20-09-201-023-0000 20-09-201-023-0000 20-09-401-004-0000 20-09-401-004-0000 20-09-211-049-0000 20-09-211-049-0000 20-09-211-049-0000 20-09-211-049-0000 20-09-211-049-0000 20-09-211-049-0000 20-09-211-049-0000 20-09-211-049-0000 20-09-211-049-0000 20-09-211-049-0000 20-09-211-049-0000 20-09-211-049-0000 20-09-211-049-0000 20-09-211-049-0000 20-09-210-0000 20-09-210-0000 20-09-210-0000 20-09-310-021-0000 20-09-310-021-0000 20-09-310-021-0000 20-09-310-021-0000 20-09-310-021-0000 20-09-310-021-0000 20-09-310-021-0000 20-09-310-021-0000 20-01-123-007-0000 20-01-123-007-0000 20-01-01-206-025-0000 20-01-01-00000 20-01-01-00000 20-01-01-00000 20-01-01-00000 20-01-01-00000 20-01-01-00000 20-01-01-00000 20-01-01-00000 20-01-01-00000 20-01-01-00000 | 3729 S GILES AVE 4640 S VINCENNES AVE 4640 S VINCENNES AVE 4640 S VINCENNES AVE 5560 S SHIELDS AVE 5135 S CALUMET AVE 4742 S PRINCETON AVE 4317 S CALUMET AVE 319 V 515T PL 4953 S PRINCETON AVE 4950 S PRINCETON AVE 4950 S PRINCETON AVE 4500 S CALUMET AVE 3733 S GILES AVE 4502 S CALUMET AVE 3733 S GILES AVE 4501 S FINICATON AVE 5341 S PRAIRIE AVE 4314 S VERNON AVE 5609 S LAFAYETTE AVE 631 E 45TH ST 4837 S CALUMET AVE 4739 S PRAIRIE AVE 4413 S WABASH AVE 4612 S WABASH AVE 5021 S FRAIRIE AVE 5255 S UNION AVE 5021 S PRAIRIE AVE 5255 S UNION AVE 5021 S FRAIRIE AVE 5255 S UNION AVE 5019 S CALUMET AVE 5616 S LA SALLE ST 5633 S PERRY AVE 5631 S SALLE ST 5633 S PERRY AVE 4407 S CALUMET AVE | Owned by City | RM-5 RM-5 RM-5 RM-5 RM-5 RM-5 RM-5 RM-5 | 3 DOUGLAS 3 GRAND BOULEVARD 3 DOUGLAS 3 ENGLEWOOD 3 WASHINGTON PARK 3 FULLER PARK 3 GRAND BOULEVARD 3 GRAND BOULEVARD 3 FULLER PARK 3 GRAND BOULEVARD 3 WASHINGTON PARK 4 GRAND BOULEVARD 5 WASHINGTON PARK 5 GRAND BOULEVARD 6 GRAND BOULEVARD 7 GRAND BOULEVARD 8 GRAND BOULEVARD 9 GRAND BOULEVARD 9 GRAND BOULEVARD 10 GRAND BOULEVARD 11 GRAND BOULEVARD 12 GRAND BOULEVARD 13 GRAND BOULEVARD 14 GRAND BOULEVARD 15 GRAND BOULEVARD 16 GRAND BOULEVARD 17 GRAND BOULEVARD 18 GRAND BOULEVARD 19 GRAND BOULEVARD 20 GRAND BOULEVARD 3 GRAND BOULEVARD 4 GRAND BOULEVARD 5 GRAND BOULEVARD 5 GRAND BOULEVARD 6 GRAND BOULEVARD 7 SEMENTIFY OF THE STAND BOULEVARD 7 SEMENTIFY OF THE STAND BOULEVARD 7 GRAND BOULEVARD | Partially Verified - | - |
| 20-09-212-031-0000 17:34-318-012-0000 17:34-318-012-0000 20-03-422-022-0000 17:34-322-042-0000 20-16-200-036-0000 20-09-201-023-0000 20-09-201-023-0000 20-09-212-032-0000 20-09-212-032-0000 20-09-211-049-0000 20-10-301-046-0000 20-10-301-046-0000 20-03-3109-0010 20-03-3109-0010 20-03-3109-0010 20-03-3109-0010 20-03-3109-0010 20-03-3109-0010 20-03-3109-0010 20-03-3109-0010 20-03-3109-0010 20-03-3109-0010 20-03-3109-0010 20-03-3109-0010 20-03-3109-0010 20-03-3109-0010 20-03-3109-0010 20-03-3109-0010 20-03-3109-0010 20-03-3109-0010 20-03-3109-0010 20-03-3109-0010 20-03-3109-0010 20-03-3109-0010 20-03-3109-0010 20-03-3109-0010 20-03-3109-0010 20-03-3109-0010 20-03-3109-0010 20-03-3109-0010 20-03-3109-0010 20-03-311-004-0000 20-03-3109-016-0000 20-03-3109-016-0000 20-03-3109-016-0000 20-03-3109-016-0000 20-03-3109-016-0000 | 3729 S GILES AVE 4640 S VINCENNES AVE 4640 S VINCENNES AVE 4640 S VINCENNES AVE 5560 S SHIELDS AVE 5135 S CALUMET AVE 4742 S PRINCETON AVE 4317 S CALUMET AVE 3928 S INDIANA AVE 319 W 51ST PL 4953 S PRINCETON AVE 4950 S PRINCETON AVE 4950 S PRINCETON AVE 4502 S CALUMET AVE 4502 S CALUMET AVE 4502 S CALUMET AVE 4503 S CALUMET AVE 4503 S CALUMET AVE 4503 S CALUMET AVE 4314 S VERNON AVE 5341 S PRAIRIE AVE 4314 S VERNON AVE 5609 S LAFAVETTE AVE 631 E 45TH ST 4837 S CALUMET AVE 4739 S PRAIRIE AVE 4739 S PRAIRIE AVE 4739 S PRAIRIE AVE 4739 S PRAIRIE AVE 5255 S UNION AVE 5221 S UNION AVE 5221 S UNION AVE 5231 S UNION AVE 5253 S PERRY AVE 5253 S PERRY AVE 5253 S PERRY AVE 5253 S PRAIRIE AVE 4407 S CALUMET AVE | Owned by City | RM-5 RM-5 RM-5 RS-3 RM-5 RS-3 RM-5 RS-3 RS-3 RS-3 RS-3 RS-3 RM-5 RM-5 RM-5 RM-5 RM-5 RM-5 RM-5 RM-5 | 3 DOUGLAS 3 GRAND BOULEVARD 3 DOUGLAS 3 ENGLEWOOD 3 WASHINGTON PARK 3 GRAND BOULEVARD 3 GRAND BOULEVARD 3 GRAND BOULEVARD 3 FULLER PARK 3 WASHINGTON PARK 3 GRAND BOULEVARD 3 GRAND BOULEVARD 3 WASHINGTON PARK 4 GRAND BOULEVARD 5 GRAND BOULEVARD 5 GRAND BOULEVARD 6 GRAND BOULEVARD 7 GRAND BOULEVARD 7 GRAND BOULEVARD 8 GRAND BOULEVARD 9 GRAND BOULEVARD 9 GRAND BOULEVARD 1 GRAND BOULEVARD 1 GRAND BOULEVARD 1 GRAND BOULEVARD 2 GRAND BOULEVARD 3 GRAND BOULEVARD 4 GRAND BOULEVARD 5 GRAND BOULEVARD 6 GRAND BOULEVARD 7 GRAND BOULEVARD 7 GRAND BOULEVARD 8 GRAND BOULEVARD 9 GRAND BOULEVARD | Partially Verified - | - |
| 20-9-212-031-0000 17-34-318-012-0000 17-34-318-012-0000 20-16-200-036-0000 20-16-200-036-0000 20-19-201-023-0000 20-03-305-003-0000 20-03-305-003-0000 20-03-305-003-0000 20-09-212-032-0000 20-09-211-049-0000 20-09-211-049-0000 20-10-301-046-0000 20-03-316-016-0000 20-03-316-016-0000 20-03-316-010-0000 20-10-312-013-0000 20-10-312-013-0000 20-10-312-013-0000 20-10-312-013-0000 20-10-110-029-0000 20-10-110-029-0000 20-10-110-029-0000 20-10-110-029-0000 20-10-110-029-0000 20-10-128-007-0000 20-10-128-007-0000 20-10-128-007-0000 20-10-128-007-0000 20-10-129-0000 20-10-123-007-0000 20-10-123-007-0000 20-10-131-001-0000 20-10-131-001-0000 20-10-131-001-0000 20-10-131-001-0000 20-10-131-001-0000 20-10-131-001-0000 20-10-131-001-0000 20-10-131-001-0000 20-10-13-007-0000 20-10-10-0000 20-10-10-0000 20-10-10-0000 20-10-10-0000 20-10-10-0000 20-10-10-0000 20-03-421-024-0000 20-03-421-024-0000 20-03-121-038-0000 | 3729 S GILES AVE 4640 S VINCENNES AVE 4640 S VINCENNES AVE 4640 S VINCENNES AVE 5560 S SHIELDS AVE 5135 S CALUMET AVE 4742 S PRINCETON AVE 4317 S CALUMET AVE 3928 S INDIANA AVE 319 W 515T PL 4953 S PRINCETON AVE 4950 S PRINCETON AVE 4503 S PRINCETON AVE 4503 S PRINCETON AVE 4503 S CALUMET AVE 4503 S CALUMET AVE 4503 S CALUMET AVE 4503 S CALUMET AVE 4504 S CALUMET AVE 43733 S GILES AVE 4015 S INDIANA AVE 5641 S PRAIRIE AVE 4314 S VERNOM AVE 5649 S LAFAYETTE AVE 631 E 45TH ST 4373 S CALUMET AVE 4739 S PRAIRIE AVE 5615 S UNION AVE 5021 S PRAIRIE AVE 5021 S PRAIRIE AVE 5031 S PRAIRIE AVE 5032 S CALUMET AVE 5033 S PRAIRIE AVE 5033 S PRAIRIE AVE 5033 S PERRY AVE 5033 S PERRY AVE 5033 S PERRY AVE 5039 S CALUMET AVE 4407 S CALUMET AVE 4400 S VINCENNES AVE 4839 S PRARIRIE AVE | Owned by City | RM-5 RM-5 RM-5 RM-5 RM-5 RM-5 RM-5 RM-5 | 3 DOUGLAS 3 GRAND BOULEVARD 3 DOUGLAS 3 ENGLEWOOD 3 WASHINGTON PARK 3 FULLER PARK 3 GRAND BOULEVARD 3 GRAND BOULEVARD 4 FULLER PARK 5 FULLER PARK 5 FULLER PARK 6 FULLER PARK 6 FULLER PARK 7 FULLER PARK 7 FULLER PARK 8 WASHINGTON PARK 9 GRAND BOULEVARD 9 WASHINGTON PARK 10 GRAND BOULEVARD 10 WASHINGTON PARK 10 GRAND BOULEVARD 11 GRAND BOULEVARD 12 GRAND BOULEVARD 13 GRAND BOULEVARD 14 GRAND BOULEVARD 15 GRAND BOULEVARD 16 GRAND BOULEVARD 17 GRAND BOULEVARD 17 GRAND BOULEVARD 18 GRAND BOULEVARD 19 GRAND BOULEVARD 19 GRAND BOULEVARD 19 GRAND BOULEVARD 20 GRAND BOULEVARD 3 GRAND BOULEVARD 3 GRAND BOULEVARD 3 GRAND BOULEVARD 4 GRAND BOULEVARD 5 GRAND BOULEVARD 5 GRAND BOULEVARD 6 GRAND BOULEVARD 7 GRAND BOULEVARD | Partially Verified - | - |
| 20-09-212-031-0000 17:34-318-012-0000 17:34-318-012-0000 20-03-422-022-0000 17:34-322-042-0000 20-16-200-036-0000 20-09-201-023-0000 20-09-201-023-0000 20-09-212-032-0000 20-09-212-032-0000 20-09-211-049-0000 20-10-301-046-0000 20-10-301-046-0000 20-03-3109-0010 20-03-3109-0010 20-03-3109-0010 20-03-3109-0010 20-03-3109-0010 20-03-3109-0010 20-03-3109-0010 20-03-3109-0010 20-03-3109-0010 20-03-3109-0010 20-03-3109-0010 20-03-3109-0010 20-03-3109-0010 20-03-3109-0010 20-03-3109-0010 20-03-3109-0010 20-03-3109-0010 20-03-3109-0010 20-03-3109-0010 20-03-3109-0010 20-03-3109-0010 20-03-3109-0010 20-03-3109-0010 20-03-3109-0010 20-03-3109-0010 20-03-3109-0010 20-03-3109-0010 20-03-3109-0010 20-03-3109-0010 20-03-311-004-0000 20-03-3109-016-0000 20-03-3109-016-0000 20-03-3109-016-0000 20-03-3109-016-0000 20-03-3109-016-0000 | 3729 S GILES AVE 4640 S VINCENNES AVE 4640 S VINCENNES AVE 4640 S VINCENNES AVE 5560 S SHIELDS AVE 5135 S CALUMET AVE 4742 S PRINCETON AVE 4317 S CALUMET AVE 3928 S INDIANA AVE 319 W 51ST PL 4953 S PRINCETON AVE 4950 S PRINCETON AVE 4950 S PRINCETON AVE 4502 S CALUMET AVE 4502 S CALUMET AVE 4502 S CALUMET AVE 4502 S CALUMET AVE 4503 S FORMETON AVE 5158 S MICHIGAN AVE 4503 S CALUMET AVE 4314 S VERNON AVE 5341 S PRAIRIE AVE 4314 S VERNON AVE 5609 S LAFAVETTE AVE 631 E 45TH ST 4837 S CALUMET AVE 4739 S PRAIRIE AVE 4739 S PRAIRIE AVE 4739 S PRAIRIE AVE 4739 S PRAIRIE AVE 5255 S UNION AVE 5221 S UNION AVE 5221 S UNION AVE 5231 S UNION AVE 5253 S PERRY AVE 5253 S PERRY AVE 5253 S PERRY AVE 5253 S PERRY AVE 5219 S CALUMET AVE 4407 S CALUMET AVE | Owned by City | RM-5 RM-5 RM-5 RS-3 RM-5 RS-3 RM-5 RS-3 RS-3 RS-3 RS-3 RS-3 RM-5 RM-5 RM-5 RM-5 RM-5 RM-5 RM-5 RM-5 | 3 DOUGLAS 3 GRAND BOULEVARD 3 DOUGLAS 3 ENGLEWOOD 3 WASHINGTON PARK 3 GRAND BOULEVARD 3 GRAND BOULEVARD 3 GRAND BOULEVARD 3 FULLER PARK 3 WASHINGTON PARK 3 GRAND BOULEVARD 3 GRAND BOULEVARD 3 WASHINGTON PARK 4 GRAND BOULEVARD 5 GRAND BOULEVARD 5 GRAND BOULEVARD 6 GRAND BOULEVARD 7 GRAND BOULEVARD 7 GRAND BOULEVARD 8 GRAND BOULEVARD 9 GRAND BOULEVARD 9 GRAND BOULEVARD 1 GRAND BOULEVARD 1 GRAND BOULEVARD 1 GRAND BOULEVARD 2 GRAND BOULEVARD 3 GRAND BOULEVARD 4 GRAND BOULEVARD 5 GRAND BOULEVARD 6 GRAND BOULEVARD 7 GRAND BOULEVARD 7 GRAND BOULEVARD 8 GRAND BOULEVARD 9 GRAND BOULEVARD | Partially Verified - | - |

| 20-16-204-044-0000 20-04-414-008-0000 20-10-310-039-0000 | | | | | | | |
|----------------------------------------------------------------------------------------------------------------------------------------------------------------------------------------------------------------------------------------------------------------------------------------------------------------------------------------------------------------------------------------------------------------------------------------------------------------------------------------------------------------------------------------------------------------------------------------------------------------------------------------------------------------------------------------------------------------------------------------------------------------------------------------------------------------------------------------------------------------------------------------------------------------------------------------------------------------------------------------------------------------------------------------------------------------|--------------------------------------------------------------------------------------------------------------------------------------------------------------------------------------------------------------------------------------------------------------------------------------------------------------------------------------------------------------------------------------------------------------------------------------------------------------------------------------------------------------------------------------------------------------------------------------------------------------------------------------------------------------------------------------------------------------------------------------------------------------------------------------------------------------------------------------------------------------------------------------------------------------------------------------------------------------------------------------------------------------------------------------------------------------------------------------------------------------------------------------------------------------------------------------------------------------------------------------------------------------------------------------------------------------------------------------------------------------------------------------------------------------------------------------------------------------------------------------------------------------------------------------------------------------------------------------------------------------------------------------------------------------------------------------------------------------------------------------------------------------------------------------------------------------------------------------------------------------------------------------------------------------------------------------------------------------------------------------------------------------------------------------------------------------------------------------------------------------------------------|-------------------------------------------------------------------------------------------------------------------------------------------------------------------------------------------------------------------------------------------------------------------------------------------------------------------------------------------------------------------------------------------------------------------------------------------------------------------------------------------------------------------------------------------------------------------------------------------------------------------------------------------------------------------------------------------------------------------------------------------------------------------------------------------------------------------------------------------------------------------------------------------------------------------------------------------------------------------------------------------------------------------------------------------------------------------------------------------------------------------------------------------------------------------------------|--------------------------------------|-----------------------------------------------------------------------------------------------------------------------------------------------------------------------------------------------------------------------------------------------------|--------------------------------------------------------------------------------------------------------------------------------------------------------------------------------------------------------------------------------------------------------------------------------------------------------------------------------------------------------------------------------------------------------------------------------------------------------------------------------------------------------------------------------------------------------------------------------------------------------------------------------------------------------------------------------------------------------------------------------------------------------------------------------------------------------------------------------------------------------------------------------------------------------------------------------------------------------------------------------------------------------------------------------------------------------------------------------------------------------------------------------------------------------------------------------------------------------------------------------------------------------------------------------------------------------------------------------------------------------------------------------------------------------------------------------------------------------------------------------------------------------------------------------------------------------------------------------------------------------------------------------------------------------------------------------------------------------------------------------------------------------------------------------------------------------------------------------------------------------------------------------------------------------------------------------------------------------------------------------------------------------------------------------------------------------------------------------------------------------------------------------|------------------------------------------------------------------------------------------------------------------------------------------------------------------------------------------------------------------------------------------------------------------------------------------------------------------------------------------------------------------------------------------------------------------------------------------------------------------------------------------------------------------------------------------------------------------------------------------------------------------------------------------------------------------------------------------------------------------------------------------|-----------------------------------------------|
| | 5550 S LA SALLE ST | , , | - | RS-3 | 3 ENGLEWOOD | Unverified | - |
| 20-10-310-033-0000 | 4447 S STEWART AVE 5332 S INDIANA AVE | Owned by City Owned by City | - | RS-3 RM-5 | 3 FULLER PARK 3 WASHINGTON PARK | Partially Verified Partially Verified | - |
| 20-09-310-037-0000 | 5232 S LOWE AVE | | - | RS-3 | 3 NEW CITY | Unverified | |
| 20-09-414-034-0000 | 5408 S SHIELDS AVE | | _ | RS-3 | 3 FULLER PARK | Unverified | - |
| 20-04-415-013-0000 | 4461 S SHIELDS AVE | | - | RS-3 | 3 FULLER PARK | Unverified | - |
| 20-03-322-019-0000 | 4618 S CALUMET AVE | Owned by City | - | RM-5 | 3 GRAND BOULEVARD | Partially Verified | |
| 17-27-108-003-0000 | 2315 S STATE ST | Owned by City | - | DX-3 | 3 NEAR SOUTH SIDE | Partially Verified | |
| 20-03-119-011-0000 | 4247 S WABASH AVE | Owned by City | - | B3-2 | 3 GRAND BOULEVARD | Partially Verified | |
| 20-10-306-035-0000 | 5206 S DR MARTIN LUTHER KING JR DR | Owned by City | - | RM-5 | 3 WASHINGTON PARK | Partially Verified | - |
| 20-10-301-025-0000 | 5221 S WABASH AVE | Owned by City | - | RT-4 | 3 WASHINGTON PARK | Partially Verified | - |
| 20-10-114-009-0000 | 4933 S MICHIGAN AVE | Owned by City | - | RM-5 | 3 GRAND BOULEVARD | Partially Verified | - |
| 20-09-318-011-0000 | 5325 S UNION AVE | Owned by City | - | RS-3 | 3 NEW CITY | Unverified | |
| 20-04-402-018-0000 | 4318 S WELLS ST | | - | RS-3 | 3 FULLER PARK | Partially Verified | |
| 20-10-111-002-0000 | 4809 S CALUMET AVE | Owned by City | - | RM-5 | 3 GRAND BOULEVARD | Partially Verified | |
| 17-34-313-016-0000 | 3724 S WABASH AVE | Owned by City | - | RM-5 | 3 DOUGLAS | Partially Verified | - |
| 20-09-416-030-0000 | 5423 S SHIELDS AVE | Owned by City | - | RS-3 | 3 FULLER PARK | Partially Verified | - |
| 20-09-417-070-0000 | 5434 S WELLS ST | | - | RS-3 | 3 FULLER PARK | Partially Verified | - |
| 20-09-400-020-0000 | 5118 S PRINCETON AVE | Owned by City | - | RS-3 | 3 FULLER PARK | Unverified | - |
| 20-03-303-015-0000 20-09-422-064-0000 | 231 E 43RD ST 5400 S DEARBORN ST | Owned by City Owned by City | - | B3-3 RT-4 | 3 GRAND BOULEVARD 3 WASHINGTON PARK | Partially Verified Partially Verified | - |
| 20-09-310-010-0000 | 5223 S UNION AVE | | - | RS-3 | 3 NEW CITY | Unverified | |
| 20-09-416-065-0000 | 5418 S PRINCETON AVE | Owned by City | _ | RS-3 | 3 FULLER PARK | Unverified | |
| 20-09-319-018-0000 | 5345 S LOWE AVE | Owned by City | _ | RS-3 | 3 NEW CITY | Partially Verified | _ |
| 20-03-207-020-0000 | 3969 S VINCENNES AVE | Owned by City | | RT-4 | 4 GRAND BOULEVARD | Unverified | _ |
| 20-03-405-037-0000 | 714 E 44TH ST | Owned by City | - | RT-4 | 4 GRAND BOULEVARD | Unverified | _ |
| 20-03-405-040-0000 | 724 E 44TH ST | | - | RT-4 | 4 GRAND BOULEVARD | Unverified | |
| 20-03-427-029-0000 | 4638 S EVANS AVE | Owned by City | - | RT-4 | 4 GRAND BOULEVARD | Unverified | |
| 20-03-201-058-0000 | 3907 S VINCENNES AVE | Owned by City | - | B3-3 | 4 GRAND BOULEVARD | Unverified | |
| 20-03-201-063-0000 | 3925 S VINCENNES AVE | Owned by City | - | RM-5 | 4 GRAND BOULEVARD | Unverified | - |
| 20-03-201-065-0000 | 3929 S VINCENNES AVE | Owned by City | - | RM-5 | 4 GRAND BOULEVARD | Unverified | - |
| 20-03-420-007-0000 | 4523 S EVANS AVE | Owned by City | - | RT-4 | 4 GRAND BOULEVARD | Unverified | - |
| 20-03-420-025-0000 | 4516 S COTTAGE GROVE AVE | Owned by City | - | B1-5 | 4 GRAND BOULEVARD | Unverified | |
| 20-03-420-006-0000 | 4521 S EVANS AVE | | - | RT-4 | 4 GRAND BOULEVARD | Verified | 11/10/1997 - |
| 20-03-202-005-0000 | 718 E PERSHING RD | | - | PD 840 | 4 OAKLAND | Partially Verified | |
| 17-35-103-004-0000 | 858 E OAKWOOD BLVD | Owned by City | - | RM-5 | 4 OAKLAND | Partially Verified | - |
| 20-02-103-004-0000 | 3936 S ELLIS AVE | Owned by City | - | RM-5 | 4 OAKLAND | Unverified | - |
| 20-02-103-018-0000 | 855 E OAKWOOD BLVD | Owned by City | - | RM-5 | 4 OAKLAND | Unverified | - |
| 20-16-207-017-0000 | 4836 S CHAMPLAIN AVE 857 E OAKWOOD BLVD | | - | RM-5 | 4 GRAND BOULEVARD | Unverified | - |
| 20-02-103-037-0000 | | | - | RM-5 | 4 OAKLAND 4 OAKLAND | Unverified Unverified | - |
| 20-02-103-042-0000 | 863 E OAKWOOD BLVD | Owned by City | - | B3-3 | | Verified | 9/27/1990 - |
| 20-02-121-012-0000 17-35-103-008-0000 | 1000 E 43RD ST 866 E OAKWOOD BLVD | Owned by City | - | B3-3 RM-5 | 4 OAKLAND 4 OAKLAND | Unverified | 9/27/1990 - |
| 17-35-103-008-0000 | 3906 S LAKE PARK AVE | Owned by City Owned by City | _ | RM-5 | 4 OAKLAND | Unverified | |
| 20-02-300-008-0000 | 4323 S COTTAGE GROVE AVE | Owned by City | _ | B1-1 | 4 KENWOOD | Unverified | |
| 20-02-300-021-0000 | 827 E 43RD ST | Owned by City | _ | B3-3 | 4 KENWOOD | Unverified | _ |
| 17-35-104-006-0000 | 3849 S LAKE PARK AVE | | | RM-5 | 4 OAKLAND | Unverified | _ |
| 20-03-217-016-0000 | 537 E BOWEN AVE | | - | RT-4 | 4 GRAND BOULEVARD | Unverified | _ |
| 20-02-102-012-0000 | 3983 S DREXEL BLVD | Owned by City | - | RM-5 | 4 OAKLAND | Unverified | |
| 20-03-211-001-0000 | 4015 S LANGLEY AVE | Owned by City | - | RT-4 | 4 GRAND BOULEVARD | Unverified | |
| 17-34-410-044-0000 | 762 E 37TH ST | Owned by City | - | RM-5 | 4 OAKLAND | Unverified | |
| 20-03-223-025-0000 | 536 E 43RD ST | Owned by City | - | RT-4 | 4 GRAND BOULEVARD | Unverified | - |
| 20-10-217-041-0000 | 510 E 50TH ST | Owned by City | - | RM-5 | 4 GRAND BOULEVARD | Verified | 9/15/1976 - |
| 20-10-226-039-0000 | 730 E 50TH PL | | - | RM-5 | 4 GRAND BOULEVARD | Unverified | - |
| 20-10-211-008-0000 | 4825 S ST LAWRENCE AVE | Owned by City | - | RM-5 | 4 GRAND BOULEVARD | Unverified | - |
| 20-10-214-006-0000 | 4812 S COTTAGE GROVE AVE | | - | C2-3 | 4 GRAND BOULEVARD | Unverified | |
| 20-03-426-036-0000 | 640 E 47TH ST | Owned by City | - | B1-1 | 4 GRAND BOULEVARD | Verified | 5/18/1999 - |
| 20-03-217-005-0000 | 515 E BOWEN AVE | Owned by City | - | RT-4 | 4 GRAND BOULEVARD | Unverified | - |
| 20-03-426-026-0000 | 4624 S LANGLEY AVE | Owned by City | - | RT-4 | 4 GRAND BOULEVARD | Unverified | - |
| 20-03-419-030-0000 20-03-225-041-0000 | 4547 S CHAMPLAIN AVE | O Willed by City | - | RT-4 | 4 GRAND BOULEVARD 4 GRAND BOULEVARD | Unverified | - |
| 20-03-226-055-0000 | 4240 S LANGLEY AVE | Owned by City | - | RT-4 | | Unverified | |
| 20-03-220-033-0000 | | Owned by City | | | | Unverified | - |
| | 702 E 43RD ST | Owned by City | - | RT-4 | 4 GRAND BOULEVARD | Unverified | |
| 20-03-227-032-0000 | 4232 S COTTAGE GROVE AVE | Owned by City | - | C1-3 | 4 GRAND BOULEVARD 4 GRAND BOULEVARD | Unverified | |
| 20-03-227-032-0000 20-03-420-037-0000 | 4232 S COTTAGE GROVE AVE 4553 S EVANS AVE | Owned by City Owned by City | - - - | C1-3 RT-4 | 4 GRAND BOULEVARD 4 GRAND BOULEVARD 4 GRAND BOULEVARD | Unverified Unverified | |
| 20-03-227-032-0000 20-03-420-037-0000 17-35-101-030-0000 | 4232 S COTTAGE GROVE AVE 4553 S EVANS AVE 3753 S ELLIS AVE | Owned by City Owned by City Owned by City | - - - | C1-3 | 4 GRAND BOULEVARD 4 GRAND BOULEVARD 4 GRAND BOULEVARD 4 OAKLAND | Unverified Unverified Verified | 2/28/1978 - 3/10/1978 - |
| 20-03-227-032-0000 20-03-420-037-0000 17-35-101-030-0000 20-03-214-030-0000 | 4232 S COTTAGE GROVE AVE 4553 S EVANS AVE | Owned by City Owned by City Owned by City Owned by City | - - - - | C1-3 RT-4 RM-5 RT-4 | 4 GRAND BOULEVARD 4 GRAND BOULEVARD 4 GRAND BOULEVARD 4 OAKLAND 4 GRAND BOULEVARD | Unverified Unverified Verified Verified | 3/10/1978 - |
| 20-03-227-032-0000 20-03-420-037-0000 17-35-101-030-0000 | 4232 S COTTAGE GROVE AVE 4553 S EVANS AVE 3753 S ELLIS AVE 610 E BOWEN AVE | Owned by City Owned by City Owned by City Owned by City Owned by City | - - - - - | C1-3 RT-4 RM-5 | 4 GRAND BOULEVARD 4 GRAND BOULEVARD 4 GRAND BOULEVARD 4 OAKLAND | Unverified Unverified Verified Verified Partially Verified | |
| 20-03-227-032-0000 20-03-420-037-0000 17-35-101-030-0000 20-03-214-030-0000 17-16-241-026-0000 | 4232 S COTTAGE GROVE AVE 4553 S EVANS AVE 3753 S ELLIS AVE 610 E BOWEN AVE 415 S FINANCIAL PL | Owned by City Owned by City Owned by City Owned by City Owned by City | - - - - - | C1-3 RT-4 RM-5 RT-4 DC-16 | 4 GRAND BOULEVARD 4 GRAND BOULEVARD 4 GRAND BOULEVARD 4 OAKLAND 4 GRAND BOULEVARD 4 LOOP | Unverified Unverified Verified Verified | 3/10/1978 - 2/11/1951 - |
| 20-03-227-032-0000 20-03-420-037-0000 17-35-101-030-0000 20-03-214-030-0000 17-16-241-026-0000 17-35-102-034-0000 | 4232 S COTTAGE GROVE AVE 4553 S EVANS AVE 3753 S ELLIS AVE 610 E BOWEN AVE 415 S FINANCIAL PL 914 E 38TH ST | Owned by City | - - - - - - | C1-3 RT-4 RM-5 RT-4 DC-16 RM-5 | 4 GRAND BOULEVARD 4 GRAND BOULEVARD 4 GRAND BOULEVARD 4 OAKLAND 4 GRAND BOULEVARD 4 LOOP 4 OAKLAND | Unverified Unverified Verified Verified Partially Verified Partially Verified | 3/10/1978 - 2/11/1951 - |
| 20-03-227-032-0000 20-03-420-037-0000 17-35-101-030-0000 20-03-214-030-0000 17-16-241-026-0000 17-35-102-034-0000 20-03-218-035-0000 | 4232 S COTTAGE GROVE AVE 4553 5 EVANS AVE 3753 S ELIIS AVE 610 E BOWEN AVE 415 S FINANCIAL PL 914 E 38TH ST 614 E 42ND ST | Owned by City | - - - - - - - - | C1-3 RT-4 RM-5 RT-4 DC-16 RM-5 RT-4 | 4 GRAND BOULEVARD 4 GRAND BOULEVARD 4 GRAND BOULEVARD 4 OAKLAND 4 GRAND BOULEVARD 4 LOOP 4 OAKLAND 4 GRAND BOULEVARD 4 GRAND BOULEVARD | Unverified Unverified Verified Verified Partially Verified Partially Verified Verified Unverified Unverified | 3/10/1978 - 2/11/1951 - |
| 20-03-227-032-0000 20-03-420-037-0000 17-35-101-030-0000 17-16-241-026-0000 17-35-102-034-0000 20-03-218-035-0000 17-16-235-022-0000 20-02-103-006-00000 20-02-300-010-0000 | 4232 S COTTAGE GROVE AVE 4553 S EVANS AVE 3753 S ELIIS AVE 610 E BOWEN AVE 415 S FINANCIAL PL 914 E 38TH 5T 614 E 42ND ST 12 W VAN BUREN ST 3941 S ELIIS AVE 4331 S COTTAGE GROVE AVE | Owned by City Owned by City | - | C1-3 RT-4 RM-5 RT-4 DC-16 RM-5 RT-4 DX-16 RM-5 B1-1 | 4 GRAND BOULEVARD 4 GRAND BOULEVARD 4 GRAND BOULEVARD 4 OAKLAND 4 GRAND BOULEVARD 4 LOOP 4 OAKLAND 4 GRAND BOULEVARD 4 LOOP 4 LOOP 4 OAKLAND 4 KENWOOD | Unverified Unverified Verified Verified Partially Verified Partially Verified Verified Unverified Unverified Unverified Unverified | 3/10/1978 - 2/11/1951 - |
| 20-03-227-032-0000 20-03-420-037-0000 17-35-101-030-0000 17-16-241-026-0000 17-35-102-034-0000 20-03-218-035-0000 17-16-235-022-0000 20-02-103-006-00000 20-02-300-010-00000 17-35-104-011-00000 | 4232 S COTTAGE GROVE AVE 4553 S EVANS AVE 3753 S ELLIS AVE 610 E BOWEN AVE 415 S FINANCIAL PL 914 E 38TH ST 1614 E 42ND ST 12 W VAN BUREN ST 3941 S ELLIS AVE 4331 S COTTAGE GROVE AVE 3865 S LAKE PARK AVE | Owned by City Owned by City | - - | C1-3 RT-4 RM-5 RT-4 DC-16 RM-5 RT-4 DX-16 RM-5 B1-1 POS-2 | 4 GRAND BOULEVARD 4 GRAND BOULEVARD 4 GRAND BOULEVARD 4 OAKLAND 4 GRAND BOULEVARD 4 LOOP 4 OAKLAND 4 GRAND BOULEVARD 4 LOOP 4 OAKLAND 4 KENWOOD 4 OAKLAND | Unverified Unverified Verified Verified Partially Verified Partially Verified Verified Unverified Unverified Unverified Unverified Unverified Unverified | 3/10/1978 - 2/11/1951 - |
| 20-03-227-032-0000 20-03-420-037-0000 17-35-101-030-0000 20-03-214-030-0000 17-16-241-026-0000 17-35-102-034-0000 20-03-218-035-0000 17-16-235-022-0000 20-02-103-006-0000 20-02-300-010-0000 17-35-104-0110-0000 20-03-06-023-0000 | 4232 S COTTAGE GROVE AVE 4553 S EVANS AVE 5153 S EVANS AVE 610 E BOWEN AVE 610 E BOWEN AVE 415 S FINANCIAL PL 914 E 38TH ST 614 E 42ND ST 12 W VAN BUREN ST 3941 S ELLIS AVE 4331 S COTTAGE GROVE AVE 3365 S LAKE PARK AVE 736 E 44TH ST | Owned by City Owned by City | - - | C1-3 RT-4 RM-5 RT-4 DC-16 RM-5 RT-4 DX-16 RM-5 B1-1 POS-2 RT-4 | 4 GRAND BOULEVARD 4 GRAND BOULEVARD 4 GRAND BOULEVARD 4 OAKLAND 4 GRAND BOULEVARD 4 LOOP 4 OAKLAND 4 GRAND BOULEVARD 4 LOOP 4 LOOP 4 OAKLAND 4 KENWOOD 4 OAKLAND 4 GRAND BOULEVARD 4 OAKLAND 6 GRAND BOULEVARD 6 GRAND BOULEVARD | Unverified Unverified Verified Verified Partially Verified Partially Verified Verified Unverified Unverified Unverified Unverified Unverified Unverified Unverified Unverified | 3/10/1978 - 2/11/1951 - |
| 20-03-227-032-0000 20-03-420-037-0000 17-35-101-030-0000 17-16-241-026-0000 17-35-102-034-0000 17-16-235-022-0000 20-03-218-035-0000 17-16-235-022-0000 20-02-103-006-0000 20-02-103-104-010-0000 17-35-104-010-0000 20-03-000 | 4232 S COTTAGE GROVE AVE 4553 S EVANS AVE 3753 S ELLIS AVE 610 E BOWEN AVE 415 S FINANCIAL PL 914 E 38TH 5T 614 E 42ND ST 12 W VAN BUREN ST 3941 S ELLIS AVE 4331 S COTTAGE GROVE AVE 3865 S LAKE PARK AVE 736 E 44TH ST 4462 S BERKELEY AVE | Owned by City | - - | C1-3 RT-4 RM-5 RT-4 DC-16 RM-5 RT-4 DX-16 RM-5 B1-1 POS-2 RT-4 | 4 GRAND BOULEVARD 4 GRAND BOULEVARD 4 GRAND BOULEVARD 4 OAKLAND 4 GRAND BOULEVARD 4 LOOP 4 OAKLAND 4 GRAND BOULEVARD 4 LOOP 4 OAKLAND 4 KENWOOD 4 OAKLAND 4 KENWOOD 4 GRAND BOULEVARD 4 KENWOOD 4 GRAND BOULEVARD 4 KENWOOD | Unverified Unverified Verified Verified Partially Verified Verified Unverified | 3/10/1978 - 2/11/1951 - |
| 20-03-227-032-0000 20-03-420-037-0000 17-35-101-030-0000 17-16-241-026-0000 17-35-102-034-0000 20-03-218-035-0000 17-16-235-022-0000 20-02-103-006-0000 20-03-218-035-0000 17-35-104-010-0000 20-03-406-023-0000 20-03-406-023-0000 20-03-406-025-0000 20-03-406-026-0000 | 4232 S COTTAGE GROVE AVE 4553 S EVANS AVE 3753 S ELLIS AVE 610 E BOWEN AVE 415 S FINANCIAL PL 914 E 38TH ST 12 W VAN BUREN ST 3941 S ELLIS AVE 4331 S COTTAGE GROVE AVE 3865 S LAKE PARK AVE 736 E 44TH ST | Owned by City | - - - - - | C1-3 RT-4 RM-5 RT-4 DC-16 RM-5 RT-4 DX-16 RM-5 B1-1 POS-2 RT-4 RT-4 RT-4 | 4 GRAND BOULEVARD 4 GRAND BOULEVARD 4 ORAND BOULEVARD 4 OAKLAND 4 GRAND BOULEVARD 4 LOOP 4 OAKLAND 4 GRAND BOULEVARD 4 LOOP 4 OAKLAND 4 KENWOOD 4 OAKLAND 4 GRAND BOULEVARD 4 GRAND BOULEVARD 4 GRAND BOULEVARD 4 GRAND BOULEVARD 4 KENWOOD 4 GRAND BOULEVARD 4 GRAND BOULEVARD | Unverified Unverified Verified Verified Partially Verified Partially Verified Verified Unverified | 3/10/1978 - 2/11/1951 - |
| 20-03-227-032-0000 20-03-220-037-0000 17-35-101-030-0000 20-03-214-030-0000 17-16-241-026-0000 17-36-102-034-0000 20-03-218-035-0000 17-16-235-022-0000 20-02-103-006-0000 20-02-300-010-0000 20-03-010-0000 20-03-040-032-0000 20-03-406-032-0000 20-03-406-032-0000 20-03-19-035-0000 | 4232 S COTTAGE GROVE AVE 4553 S EVANS AVE 5153 S EVANS AVE 610 E BOWEN AVE 610 E BOWEN AVE 415 S FINANCIAL PL 914 E 38TH ST 614 E 42ND ST 12 W VAN BUREN ST 3941 S ELLIS AVE 4331 S COTTAGE GROVE AVE 3365 S LAKE PARK AVE 736 E 44TH ST 4462 S BERKELEY AVE 744 E 44TH ST 724 E 42ND ST | Owned by City | - - | C1-3 RT-4 RM-5 RT-4 DC-16 RM-5 RT-4 DX-16 RM-5 B1-1 POS-2 RT-4 RT-4 RT-4 | 4 GRAND BOULEVARD 4 GRAND BOULEVARD 4 GRAND BOULEVARD 4 OAKLAND 4 GRAND BOULEVARD 4 LOOP 4 OAKLAND 4 GRAND BOULEVARD 4 LOOP 4 OAKLAND 4 KENWOOD 4 OAKLAND 4 GRAND BOULEVARD | Unverified Unverified Verified Verified Partially Verified Partially Verified Verified Unverified | 3/10/1978 - 2/11/1951 - |
| 20-03-227-032-0000 20-03-420-037-0000 17-35-101-030-0000 20-03-214-030-0000 17-16-241-026-0000 17-35-102-034-0000 17-16-235-022-0000 20-02-103-006-0000 20-02-103-006-0000 20-02-300-010-0000 17-35-104-010-0000 20-03-406-028-0000 20-03-406-026-0000 20-03-406-026-0000 20-03-310-010-0000 17-35-101-016-0000 | 4232 S COTTAGE GROVE AVE 4553 S EVANS AVE 3753 S ELLIS AVE 610 E BOWEN AVE 415 S FINANCIAL PL 914 E 38TH ST 614 E 42ND ST 12 W VAN BUREN ST 3941 S ELLIS AVE 4331 S COTTAGE GROVE AVE 3865 S LAKE PARK AVE 736 E 44TH ST 4462 S BERKELEY AVE 744 E 44TH ST 724 E 42ND ST 3723 S ELLIS AVE | Owned by City | - - - - - | C1-3 RT-4 RM-5 RT-4 DC-16 RM-5 RT-4 DX-16 RM-5 B1-1 POS-2 RT-4 RT-4 RT-4 RT-4 RT-4 RM-5 | 4 GRAND BOULEVARD 4 GRAND BOULEVARD 4 GRAND BOULEVARD 4 OAKLAND 4 GRAND BOULEVARD 4 OAKLAND 4 GRAND BOULEVARD 4 LOOP 4 OAKLAND 4 KENWOOD 4 OAKLAND 4 KENWOOD 4 GRAND BOULEVARD 4 KENWOOD 4 GRAND BOULEVARD | Unverified Unverified Verified Verified Partially Verified Verified Unverified | 3/10/1978 - 2/11/1951 - |
| 20-03-227-032-0000 20-03-420-037-0000 17-35-101-030-0000 17-16-241-026-0000 17-16-241-026-0000 17-16-235-022-0000 20-03-218-035-0000 17-16-235-022-0000 20-02-300-010-0000 20-03-3104-010-0000 20-03-406-023-0000 20-03-406-023-0000 20-03-219-035-0000 20-03-219-035-0000 17-35-101-106-0000 17-35-101-106-0000 | 4232 S COTTAGE GROVE AVE 4553 S EVANS AVE 3753 S ELLIS AVE 610 E BOWEN AVE 415 S FINANCIAL PL 914 E 38TH ST 12 W VAN BUREN ST 3941 S ELLIS AVE 4331 S COTTAGE GROVE AVE 3865 S LAKE PARK AVE 736 E 44TH ST 724 E 44TH ST 724 E 42ND ST 3723 S ELLIS AVE 3757 S ELLIS AVE | Owned by City | - - - - - - - - | C1-3 RT-4 RM-5 RT-4 DC-16 RM-5 RT-4 DC-16 RM-5 B1-1 POS-2 RT-4 RT-4 RT-4 RT-4 RT-4 RT-4 RT-5 RM-5 RM-5 | 4 GRAND BOULEVARD 4 GRAND BOULEVARD 4 OAKLAND 4 OAKLAND 6 GRAND BOULEVARD 4 CARND BOULEVARD 4 CARND BOULEVARD 4 GRAND BOULEVARD 4 LOOP 4 OAKLAND 4 KENWOOD 4 OAKLAND 4 KENWOOD 4 CRAND BOULEVARD 4 KENWOOD 4 GRAND BOULEVARD 4 KENWOOD 4 GRAND BOULEVARD 4 GRAND BOULEVARD 4 GRAND BOULEVARD 4 GRAND BOULEVARD 4 OAKLAND 4 OAKLAND | Unverified Unverified Verified Verified Partially Verified Partially Verified Verified Unverified | 3/10/1978 - 2/11/1951 - |
| 20-03-227-032-0000 20-03-220-032-0000 17-35-101-030-0000 17-16-241-026-0000 17-16-241-026-0000 17-16-235-022-0000 20-03-218-035-0000 17-16-235-022-0000 20-02-103-006-0000 20-02-300-010-0000 20-02-307-065-0000 20-02-307-065-0000 20-03-219-035-0000 17-35-101-0116-0000 17-35-101-0116-0000 17-35-101-0116-0000 17-35-101-0116-0000 17-35-101-0116-0000 17-35-101-0116-0000 17-35-101-0116-0000 17-35-101-0116-0000 | 4232 S COTTAGE GROVE AVE 4553 S EVANS AVE 5353 S EVANS AVE 610 E BOWEN AVE 610 E BOWEN AVE 415 S FINANCIAL PL 914 E 38TH ST 614 E 42ND ST 12 W VAN BUREN ST 3941 S ELLIS AVE 4331 S COTTAGE GROVE AVE 3365 S LAKE PARK AVE 736 E 44TH ST 744 E 44TH ST 744 E 44TH ST 774 E 42ND ST 3723 S ELLIS AVE 3755 S ELLIS AVE 3756 S LAKE PARK AVE | Owned by City | - - - - - | C1-3 RT-4 RM-5 RM-5 RT-4 DC-16 RM-5 RT-4 DX-16 RM-5 B1-1 POS-2 RT-4 RT-4 RT-4 RT-4 RT-4 RM-5 RM-5 RM-5 RM-5 | 4 GRAND BOULEVARD 4 GRAND BOULEVARD 4 GRAND BOULEVARD 4 OAKLAND 4 GRAND BOULEVARD 4 OAKLAND 4 GRAND BOULEVARD 4 LOOP 4 OAKLAND 4 CAND 4 OAKLAND 4 GRAND BOULEVARD 4 OAKLAND 4 OAKLAND 4 OAKLAND 4 OAKLAND 4 OAKLAND | Unverified Unverified Verified Verified Verified Partially Verified Verified Unverified | 3/10/1978 - 2/11/1951 - |
| 20-03-227-032-0000 20-03-420-037-0000 17-35-101-030-0000 20-03-214-030-0000 17-16-241-026-0000 17-35-102-034-0000 17-16-235-022-0000 20-02-130-006-0000 20-02-300-010-0000 17-35-104-010-0000 20-03-406-028-0000 20-03-406-026-0000 20-03-406-026-0000 20-03-101-010-0000 17-35-101-010-0000 17-35-101-010-0000 17-35-101-010-0000 17-35-101-010-0000 20-011-101-010000 | 4232 S COTTAGE GROVE AVE 4553 S EVANS AVE 3753 S ELLIS AVE 610 E BOWEN AVE 415 S FINANCIAL PL 914 E 38TH ST 614 E 42ND ST 12 W VAN BUREN ST 3941 S ELLIS AVE 4331 S COTTAGE GROVE AVE 3865 S LAKE PARK AVE 736 E 44TH ST 4462 S BERKELEY AVE 744 E 42TH ST 724 E 42ND ST 3753 E LLIS AVE 3757 S ELLIS AVE 3757 S ELLIS AVE 3756 S LAKE PARK AVE 4734 S INGLESIDE AVE | Owned by City | - - - - - - - - | C1-3 RT-4 DC-16 RM-5 RT-4 DC-16 RM-5 B1-1 POS-2 RT-4 RT-4 RT-4 RT-4 RT-4 RT-4 RT-4 RT-4 | 4 GRAND BOULEVARD 4 GRAND BOULEVARD 4 GRAND BOULEVARD 4 OAKLAND 4 GRAND BOULEVARD 4 LOOP 4 OAKLAND 4 GRAND BOULEVARD 4 LOOP 4 OAKLAND 4 KENWOOD 4 OAKLAND 4 KENWOOD 4 GRAND BOULEVARD 4 KENWOOD 4 GRAND BOULEVARD 4 GRAND BOULEVARD 4 GRAND BOULEVARD 4 GRAND BOULEVARD 4 OAKLAND | Unverified Unverified Verified Verified Verified Partially Verified Verified Unverified | 3/10/1978 - 2/11/1951 - |
| 20-03-227-032-0000 20-03-420-037-0000 17-35-101-030-0000 17-16-241-026-0000 17-16-241-026-0000 17-16-235-022-0000 20-03-218-035-0000 17-16-235-022-0000 20-02-300-010-0000 20-03-306-0000 20-03-406-023-0000 20-03-406-025-0000 20-03-406-025-0000 21-35-101-016-0000 17-35-101-016-0000 17-35-101-016-0000 17-35-101-016-0000 17-35-101-016-0000 17-35-101-016-0000 17-35-101-018-0000 20-11-101-013-0000 20-11-110-113-0000 | 4232 S COTTAGE GROVE AVE 4553 S EVANS AVE 3753 S ELLIS AVE 610 E BOWEN AVE 415 S FINANCIAL PL 914 E 38TH ST 614 E 42ND ST 12 W VAN BUREN ST 3941 S ELLIS AVE 4331 S COTTAGE GROVE AVE 3865 S LAKE PARK AVE 736 E 44TH ST 724 E 42ND ST 724 E 42ND ST 724 E 42ND ST 3753 S ELLIS AVE 3756 S LAKE PARK AVE 4745 S BERKELEY AVE 744 E 42ND ST 3723 S ELLIS AVE 3756 S LAKE PARK AVE 4745 S INGEISIOE AVE 4745 S INGEISIOE AVE 5031 S WOODLAWN AVE | Owned by City | - - - - - - - - | C1-3 RT-4 DC-16 RM-5 RT-4 DX-16 RM-5 B1-1 POS-2 RT-4 RT-4 RT-4 RT-4 RT-4 RT-5 RM-5 RM-5 RM-5 RM-5 RM-5 RM-5 RM-5 RM | 4 GRAND BOULEVARD 4 GRAND BOULEVARD 4 OAKLAND 4 GRAND BOULEVARD 4 OAKLAND 4 GRAND BOULEVARD 4 LOOP 4 OAKLAND 4 GRAND BOULEVARD 4 LOOP 4 OAKLAND 4 KENWOOD 4 OAKLAND 4 GRAND BOULEVARD 4 KENWOOD 4 GRAND BOULEVARD 4 GRAND BOULEVARD 4 GRAND BOULEVARD 4 GRAND BOULEVARD 4 OAKLAND 4 KENWOOD 4 KENWOOD | Unverified Unverified Verified Verified Verified Partially Verified Verified Unverified | 3/10/1978 - 2/11/1951 - |
| 20-03-227-032-0000 20-03-420-037-0000 17-35-101-030-0000 20-03-214-030-0000 17-16-241-026-0000 17-35-102-034-0000 17-16-235-022-0000 20-02-130-006-0000 20-02-300-010-0000 17-35-104-010-0000 20-03-406-028-0000 20-03-406-026-0000 20-03-406-026-0000 20-03-101-010-0000 17-35-101-010-0000 17-35-101-010-0000 17-35-101-010-0000 17-35-101-010-0000 20-011-101-010000 | 4232 S COTTAGE GROVE AVE 4553 S EVANS AVE 3753 S ELLIS AVE 610 E BOWEN AVE 415 S FINANCIAL PL 914 E 38TH ST 614 E 42ND ST 12 W VAN BUREN ST 3941 S ELLIS AVE 4331 S COTTAGE GROVE AVE 3865 S LAKE PARK AVE 736 E 44TH ST 4462 S BERKELEY AVE 744 E 42TH ST 724 E 42ND ST 3753 E LLIS AVE 3757 S ELLIS AVE 3757 S ELLIS AVE 3756 S LAKE PARK AVE 4734 S INGLESIDE AVE | Owned by City | - - - - - - - - | C1-3 RT-4 DC-16 RM-5 RT-4 DC-16 RM-5 B1-1 POS-2 RT-4 RT-4 RT-4 RT-4 RT-4 RT-4 RT-4 RT-4 | 4 GRAND BOULEVARD 4 GRAND BOULEVARD 4 GRAND BOULEVARD 4 OAKLAND 4 GRAND BOULEVARD 4 LOOP 4 OAKLAND 4 GRAND BOULEVARD 4 LOOP 4 OAKLAND 4 KENWOOD 4 OAKLAND 4 KENWOOD 4 GRAND BOULEVARD 4 KENWOOD 4 GRAND BOULEVARD 4 GRAND BOULEVARD 4 GRAND BOULEVARD 4 GRAND BOULEVARD 4 OAKLAND | Unverified Unverified Verified Verified Verified Partially Verified Verified Unverified | 3/10/1978 - 2/11/1951 - |
| 20-03-227-032-0000 20-03-220-037-0000 17-35-101-030-0000 20-03-214-030-0000 17-16-241-026-0000 17-36-102-034-0000 20-03-218-035-0000 17-16-235-022-0000 20-02-103-006-0000 20-02-300-010-0000 20-02-307-065-0000 20-02-307-065-0000 20-03-219-035-0000 17-35-101-011-010000 17-35-101-011-010000 17-35-101-011-010000 20-11-101-011-0000 20-11-101-011-0000 20-11-101-011-0000 | 4232 S COTTAGE GROVE AVE 4553 S EVANS AVE 4553 S EVANS AVE 5135 S EVANS AVE 610 E BOWEN AVE 415 S FINANCIAL PL 914 E 38TH ST 614 E 42ND ST 12 W VAN BUREN ST 3941 S ELLIS AVE 4331 S COTTAGE GROVE AVE 4381 S COTTAGE GROVE AVE 736 E 44TH ST 4462 S BERKELEY AVE 744 E 44TH ST 724 E 42ND ST 3723 S ELLIS AVE 3755 S ELLIS AVE 3756 S LAKE PARK AVE 4734 S INGLESIDE AVE 6031 S WOODLAWN AVE 4739 S COTTAGE GROVE AVE | Owned by City | - - - - - - - - | C1-3 RT-4 DC-16 RM-5 RT-4 DC-16 RM-5 B1-1 POS-2 RT-4 RT-4 RT-4 RT-4 RT-4 RM-5 RM-5 RM-5 RM-5 RM-5 RM-5 RM-5 RM-5 | 4 GRAND BOULEVARD 4 GRAND BOULEVARD 4 GRAND BOULEVARD 4 OAKLAND 4 GRAND BOULEVARD 4 LOOP 4 OAKLAND 4 GRAND BOULEVARD 4 LOOP 4 OAKLAND 4 KENWOOD 4 OAKLAND 4 GRAND BOULEVARD 4 OAKLAND 4 OAKLAND 4 OAKLAND 4 OAKLAND 4 OAKLAND 4 KENWOOD 4 KENWOOD 4 KENWOOD | Unverified Unverified Verified Verified Verified Partially Verified Verified Verified Unverified | 3/10/1978 - 2/11/1951 - |
| 20-03-227-032-0000 20-03-420-037-0000 17-35-101-030-0000 20-03-214-030-0000 17-16-241-026-0000 17-36-2034-0000 20-03-218-035-0000 17-16-235-022-0000 20-02-103-006-0000 20-02-300-010-0000 17-35-104-010-0000 20-03-406-026-0000 20-03-406-026-0000 20-03-406-026-0000 17-35-101-016-0000 17-35-101-019-0000 17-35-101-019-0000 20-01-101-013-0000 20-11-110-013-0000 20-11-110-017-0000 20-11-110-017-0000 20-11-110-017-0000 20-03-245-002-0000 | 4232 S COTTAGE GROVE AVE 4553 S EVANS AVE 3753 S ELLIS AVE 610 E BOWEN AVE 415 S FINANCIAL PL 914 E 38TH ST 614 E 42ND ST 12 W VAN BUREN ST 3941 S ELLIS AVE 4331 S COTTAGE GROVE AVE 43865 S LAKE PARK AVE 736 E 44TH ST 4462 S BERKELEY AVE 744 E 42TH ST 724 E 42ND ST 3753 E LLIS AVE 3757 S ELLIS AVE 3757 S ELLIS AVE 3757 S ELLIS AVE 4734 S INGLESIDE AVE 5031 S WOODLAWN AVE 4739 S COTTAGE GROVE AVE 4615 S ST LAWRENCE AVE | Owned by City | - - - - - - - - | C1-3 RT-4 DC-16 RM-5 RT-4 DX-16 B1-1 POS-2 RT-4 RT-4 RT-4 RT-4 RT-4 RT-4 RT-4 RM-5 RM-5 RM-5 RM-5 RM-5 RM-5 RM-5 RM-5 | 4 GRAND BOULEVARD 4 GRAND BOULEVARD 4 GRAND BOULEVARD 4 OAKLAND 4 GRAND BOULEVARD 4 LOOP 4 OAKLAND 4 GRAND BOULEVARD 4 LOOP 4 OAKLAND 4 CARND BOULEVARD 4 CARND BOULEVARD 4 KENWOOD 4 GRAND BOULEVARD 4 GRAND BOULEVARD 4 GRAND BOULEVARD 4 OAKLAND 4 CARND BOULEVARD 4 KENWOOD 4 KENWOOD 4 KENWOOD 4 KENWOOD 4 KENWOOD 4 KENWOOD 4 GRAND BOULEVARD | Unverified Unverified Verified Verified Verified Partially Verified Verified Unverified | 3/10/1978 - 2/11/1951 - |
| 20-03-227-032-0000 20-03-220-037-0000 17-35-101-030-0000 17-16-241-026-0000 17-16-241-026-0000 17-16-241-026-0000 17-16-235-022-0000 20-03-218-035-0000 20-03-218-035-0000 20-03-00-010-0000 20-03-00-010-0000 20-03-406-023-0000 20-03-219-035-0000 20-03-219-035-0000 17-35-101-016-0000 17-35-101-016-0000 17-35-101-016-0000 17-35-101-016-0000 17-35-101-010-0000 20-11-121-217-0000 20-11-101-017-0000 20-11-100-017-0000 20-03-425-002-0000 | 4232 S COTTAGE GROVE AVE 4553 S EVANS AVE 3753 S ELLIS AVE 610 E BOWEN AVE 415 S FINANCIAL PL 914 E 38TH ST 614 E 42ND ST 12 W VAN BUREN ST 3941 S ELLIS AVE 4331 S COTTAGE GROVE AVE 43815 S LAKE PARK AVE 736 E 44TH ST 4462 S BERKELEY AVE 744 E 42TH ST 724 E 42ND ST 3753 E LLIS AVE 3757 S ELLIS AVE 3757 S ELLIS AVE 4734 S INGLESIDE AVE 5031 S WOODLAWN AVE 4739 S COTTAGE GROVE AVE 4616 S CHAMPLAIN AVE 4616 S CHAMPLAIN AVE 4616 S CHAMPLAIN AVE 4628 LANGLEY AVE 46335 S LAWENCE AVE 46335 S LAWENCE AVE 46335 S LAWENCE AVE 46335 S LAWENCE AVE 46335 S LANGLEY AVE | Owned by City | - - - - - - - - | C1-3 RT-4 DC-16 RT-4 DC-16 RT-5 RT-4 DX-16 B1-1 POS-2 RT-4 RT-4 RT-4 RT-4 RT-4 RT-4 RT-4 RT-4 | 4 GRAND BOULEVARD 4 GRAND BOULEVARD 4 GRAND BOULEVARD 4 OAKLAND 4 GRAND BOULEVARD 4 LOOP 4 OAKLAND 4 GRAND BOULEVARD 4 LOOP 4 OAKLAND 4 KENWOOD 4 GRAND BOULEVARD 4 KENWOOD 4 GRAND BOULEVARD 4 GRAND BOULEVARD 4 OAKLAND 4 OAKLAND 4 OAKLAND 4 OAKLAND 4 OAKLAND 4 OAKLAND 6 GRAND BOULEVARD 6 GRAND BOULEVARD 7 OAKLAND 8 OAKLAND 9 OAKLAND | Unverified Unverified Verified Verified Verified Partially Verified Partially Verified Verified Unverified | 3/10/1978 - 2/11/1951 - |
| 20-03-227-032-0000 20-03-220-037-0000 17-35-101-030-0000 17-16-241-026-0000 17-16-241-026-0000 17-16-241-026-0000 17-16-235-022-0000 20-03-218-035-0000 20-03-218-035-0000 20-03-010-0000 20-03-00-010-0000 20-03-0406-023-0000 20-03-406-023-0000 20-03-219-035-0000 17-35-101-016-0000 17-35-101-016-0000 17-35-101-016-0000 17-35-101-016-0000 17-35-101-016-0000 20-03-249-031-0000 20-11-121-2127-0000 20-11-101-017-0000 20-03-425-017-0000 20-03-425-017-0000 20-03-425-017-0000 20-03-425-017-0000 20-03-425-017-0000 20-03-405-010-0000 20-03-405-010-0000 20-03-201-055-0000 | 4232 S COTTAGE GROVE AVE 4553 S EVANS AVE 5353 S EVANS AVE 610 E BOWEN AVE 610 E BOWEN AVE 415 S FINANCIAL PL 914 E 38TH ST 614 E 42ND ST 12 W VAN BUREN ST 3941 S ELLIS AVE 4331 S COTTAGE GROVE AVE 4331 S COTTAGE GROVE AVE 736 E 44TH ST 4462 S BERKELEY AVE 744 E 44TH ST 724 E 42ND ST 3723 S ELLIS AVE 3755 S ELLIS AVE 3755 S ELLIS AVE 3756 S LAKE PARK AVE 4734 S INGLESIDE AVE 6031 S WOODDLAWN AVE 4739 S COTTAGE GROVE AVE 4615 S ST LAWERNEC AVE 4616 S CHAMPLAIN AVE 4329 S LANGLEY AVE 4335 S LANGLEY AVE 4335 S LANGLEY AVE 4335 S LANGLEY AVE | Owned by City | - - - - - - - - | C1-3 RT-4 DC-16 RT-4 DX-16 RM-5 B1-1 DX-16 RM-5 B1-1 RT-4 RT-4 RT-4 RT-4 RT-4 RT-5 RM-5 RM-5 RM-5 RM-5 RM-5 RM-5 RM-5 RM | 4 GRAND BOULEVARD 4 OAKLAND 4 GRAND BOULEVARD | Unverified Unverified Verified Verified Verified Verified Partially Verified Verified Unverified | 3/10/1978 - 2/11/1951 - |
| 20-03-227-032-0000 20-03-220-037-0000 17-36-101-030-0000 17-16-241-026-0000 17-16-241-026-0000 17-16-241-026-0000 17-16-235-022-0000 20-03-218-035-0000 21-03-006-0000 20-02-103-006-0000 20-02-300-010-0000 20-03-300-010-0000 20-03-406-023-0000 20-03-219-035-0000 17-35-104-011-0000 20-03-219-035-0000 17-35-101-011-010000 17-35-101-011-010000 20-11-101-011-0000 20-11-101-011-0000 20-11-101-011-0000 20-11-101-011-0000 20-11-011-011-0000 20-03-425-017-0000 20-03-425-017-0000 20-03-405-011-0000 20-03-405-011-0000 20-03-405-011-0000 20-03-405-011-0000 20-03-405-011-0000 20-03-226-012-0000 20-03-226-012-0000 20-03-226-012-0000 | 4232 S COTTAGE GROVE AVE 4553 S EVANS AVE 4553 S EVANS AVE 610 E BOWEN AVE 610 E BOWEN AVE 415 S FINANCIAL PL 914 E 38TH ST 614 E 42ND ST 12 W VAN BUREN ST 3941 S ELUS AVE 4331 S COTTAGE GROVE AVE 4331 S COTTAGE GROVE AVE 3865 S LAKE PARK AVE 736 E 44TH ST 4462 S BERKELEY AVE 744 E 44TH ST 724 E 42ND ST 3723 S ELUIS AVE 3756 S LAKE PARK AVE 4734 S INGLESIDE AVE 6734 S INGLESIDE AVE 6735 S T LAWENCE AVE 4745 S COTTAGE GROVE AVE 4615 S ST LAWRENCE AVE 4329 S LANGLEY AVE 4335 S LANGLEY AVE 651 E PERSHING RD 710 E 43R0 ST | Owned by City | - - - - - - - - | C1-3 RT-4 DC-16 RT-4 DC-16 RT-5 RT-4 DX-16 RM-5 B1-1 POS-2 RT-4 RT-4 RT-4 RT-4 RM-5 RM-5 RM-5 RM-5 RM-5 RM-5 RM-5 RM-5 | 4 GRAND BOULEVARD 4 GRAND BOULEVARD 4 GRAND BOULEVARD 4 OAKLAND 4 GRAND BOULEVARD 4 LOOP 4 OAKLAND 4 GRAND BOULEVARD 4 LOOP 4 OAKLAND 4 KENWOOD 4 OAKLAND 4 GRAND BOULEVARD 4 GRAND BOULEVARD 4 GRAND BOULEVARD 4 GRAND BOULEVARD 4 OAKLAND 4 OAKLAND 4 OAKLAND 4 OAKLAND 4 OAKLAND 4 OAKLAND 6 OAKLAND 6 OAKLAND 7 OAKLAND 7 OAKLAND 8 OAKLAND 8 OAKLAND 9 OAKLAND | Unverified Unverified Verified Verified Verified Partially Verified Verified Verified Unverified | 3/10/1978 - 2/11/1951 - |
| 20-03-227-032-0000 20-03-420-037-0000 17-35-101-030-0000 20-03-214-030-0000 17-16-241-026-0000 17-36-2034-0000 20-03-218-035-0000 17-16-235-022-0000 20-02-103-006-0000 20-02-300-010-0000 17-35-104-010-0000 20-03-406-023-0000 20-03-406-026-0000 20-03-406-036-0000 17-35-101-016-0000 17-35-101-016-0000 17-35-101-016-0000 17-35-101-016-0000 17-35-101-016-0000 20-03-219-05-0000 20-03-219-05-0000 20-03-219-05-0000 20-03-425-017-0000 20-03-405-010-0000 20-03-405-013-0000 20-03-405-013-0000 20-03-405-013-0000 20-03-405-013-0000 20-03-201-055-00000 20-03-420-010-0000 20-03-420-010-0000 20-03-420-010-0000 20-03-420-010-0000 20-03-420-010-0000 20-03-420-010-0000 20-03-420-010-0000 20-03-420-010-0000 20-03-420-010-0000 20-03-420-010-0000 20-03-420-010-0000 20-03-420-010-0000 | 4232 S COTTAGE GROVE AVE 4553 S EVANS AVE 3753 S ELLIS AVE 610 E BOWEN AVE 415 S FINANCIAL PL 914 E 38TH ST 614 E 42ND ST 12 W VAN BUREN ST 3941 S ELLIS AVE 4331 S COTTAGE GROVE AVE 43815 S LAKE PARK AVE 736 E 44TH ST 4462 S BERKELEY AVE 744 E 42TH ST 724 E 42ND ST 3723 S ELLIS AVE 3757 S ELLIS AVE 3757 S ELLIS AVE 4734 S INGLESIDE AVE 5031 S WOODLAWN AVE 4739 S COTTAGE GROVE AVE 4616 S CHAMPLAIN AVE 4329 S LANGLEY AVE 4335 S LANGLEY AVE 651 E PERSHING RD 710 E 43RD ST 4556 S COTTAGE GROVE AVE | Owned by City | | C1-3 RT-4 DC-16 RT-4 DC-16 RT-5 RT-4 DX-16 B1-1 POS-2 RT-4 RT-4 RT-4 RT-4 RT-4 RT-4 RT-4 RT-5 RT-4 RT-4 RT-5 RT-4 RT-5 RT-6 RT-7 RT-7 RT-7 RT-7 RT-7 RT-7 RT-7 RT-7 | 4 GRAND BOULEVARD 4 KENWOOD 4 GAKLAND 4 KENWOOD 4 GRAND BOULEVARD 4 GRAND BOULEVARD 4 OAKLAND 4 CARAND BOULEVARD 4 GRAND BOULEVARD 4 GRAND BOULEVARD 4 KENWOOD 4 KENWOOD 4 KENWOOD 4 KENWOOD 4 KENWOOD 4 GRAND BOULEVARD | Unverified Unverified Verified Verified Verified Partially Verified Verified Unverified | 3/10/1978 - 2/11/1951 - 4/19/1976 |
| 20-03-227-032-0000 20-03-227-032-0000 17-35-101-030-0000 17-16-241-026-0000 17-16-241-026-0000 17-16-241-026-0000 17-16-235-022-0000 20-03-218-035-0000 20-03-208-010-0000 20-03-006-0000 20-03-006-0000 20-03-006-0000 20-03-206-0000 20-03-218-035-0000 17-35-101-016-0000 17-35-101-016-0000 17-35-101-016-0000 17-35-101-016-0000 20-13-20-000 20-03-219-035-0000 20-03-219-035-0000 20-03-219-035-0000 20-03-219-035-0000 20-03-219-035-0000 20-03-219-035-0000 20-03-219-035-0000 20-03-219-035-0000 20-03-219-035-0000 20-03-219-035-0000 20-03-219-035-0000 20-03-219-035-0000 20-03-219-035-0000 20-03-219-035-0000 20-03-226-012-0000 20-03-226-012-0000 20-03-226-012-0000 20-03-202-0006-0000 | 4232 S COTTAGE GROVE AVE 4553 S EVANS AVE 3753 S ELLIS AVE 610 E BOWEN AVE 415 S FINANCIAL PL 914 E 38TH ST 614 E 42ND ST 12 W VAN BUREN ST 3941 S ELLIS AVE 4331 S COTTAGE GROVE AVE 4331 S COTTAGE GROVE AVE 736 E 44TH ST 4462 S BERKELEY AVE 744 E 44TH ST 724 E 42ND ST 3723 S ELLIS AVE 3755 S ELLIS AVE 3755 S ELLIS AVE 4734 S INGLESIDE AVE 4734 S INGLESIDE AVE 4734 S INGLESIDE AVE 4734 S INGLESIDE AVE 4735 S COTTAGE GROVE AVE 4615 S ST LAWENCE AVE 4615 S T LAWENCE AVE 4329 S LANGLEY AVE 4329 S LANGLEY AVE 4329 S LANGLEY AVE 4325 S LANGLEY AVE 6556 S COTTAGE GROVE AVE 5565 S COTTAGE GROVE AVE 710 E 43RD ST | Owned by City | | C1-3 RT-4 DC-16 RT-4 DX-16 RM-5 B1-1 DX-16 RM-5 B1-1 RT-4 RT-4 RT-4 RT-4 RT-4 RT-5 RM-5 RM-5 RM-5 RM-5 RM-5 RM-5 RM-5 RM | 4 GRAND BOULEVARD 4 GRAND BOULEVARD 4 GRAND BOULEVARD 4 OAKLAND 4 GRAND BOULEVARD 4 OAKLAND 6 GRAND BOULEVARD 6 GRAND BOULEVARD 7 OAKLAND 7 OAKLAND 7 OAKLAND 7 OAKLAND 7 OAKLAND 8 OAKLAND 8 OAKLAND 9 OAKLAND | Unverified Unverified Verified Verified Verified Verified Partially Verified Verified Unverified | 3/10/1978 - 2/11/1951 - 4/19/1976 - |
| 20-03-227-032-0000 20-03-420-037-0000 17-35-101-030-0000 17-16-241-026-0000 17-16-241-026-0000 17-16-241-026-0000 17-16-241-026-0000 17-16-235-022-0000 20-03-218-035-0000 20-02-103-006-0000 20-02-300-010-0000 20-03-300-010-0000 20-03-406-025-0000 20-03-219-035-0000 17-35-104-011-0000 17-35-101-011-010000 17-35-101-011-010000 17-35-101-011-010000 20-03-219-035-0000 20-11-101-011-0000 20-11-101-011-0000 20-03-425-017-0000 20-03-425-017-0000 20-03-425-017-0000 20-03-425-017-0000 20-03-425-017-0000 20-03-425-017-0000 20-03-425-017-0000 20-03-425-017-0000 20-03-425-017-0000 20-03-425-017-0000 20-03-425-017-0000 20-03-425-017-0000 20-03-425-017-0000 20-03-425-017-0000 20-03-425-017-0000 20-03-425-017-0000 20-03-425-017-0000 20-03-425-002-0000 20-03-426-003-0000 20-03-426-005-0000 20-03-426-005-0000 | 4232 S COTTAGE GROVE AVE 4553 S EVANS AVE 4553 S EVANS AVE 4553 S EVANS AVE 610 E BOWEN AVE 415 S FINANCIAL PL 914 E 38TH ST 614 E 42ND ST 12 W VAN BUREN ST 3941 S ELUS AVE 4331 S COTTAGE GROVE AVE 4331 S COTTAGE GROVE AVE 4381 S COTTAGE GROVE AVE 736 E 44TH ST 4462 S BERKELEY AVE 744 E 44TH ST 724 E 42ND ST 3723 S ELUIS AVE 3757 S ELUIS AVE 3756 S LAKE PARK AVE 4734 S INGLESIDE AVE 5031 S WOODLAWN AVE 4739 S COTTAGE GROVE AVE 4615 S ST LAWRENCE AVE 4615 S ST LAWRENCE AVE 4335 S LANGLEY AVE 4355 S COTTAGE GROVE AVE 4355 S COTTAGE GROVE AVE 4356 S COTTAGE GROVE AVE 4356 S COTTAGE GROVE AVE 4356 S COTTAGE GROVE AVE 510 E PERSHING RD 710 E 43RD ST 4556 S COTTAGE GROVE AVE 722 E PERSHING RD 643 E 46TH ST | Owned by City | | C1-3 RT-4 DC-16 RT-4 DC-16 RT-5 B1-1 POS-2 RT-4 RT-4 RT-4 RT-4 RT-4 RT-4 RT-5 RM-5 RM-5 RM-5 RM-5 RM-5 RM-5 RM-5 RM | 4 GRAND BOULEVARD 4 GRAND BOULEVARD 4 GRAND BOULEVARD 4 OAKLAND 4 GRAND BOULEVARD 4 LOOP 4 OAKLAND 4 GRAND BOULEVARD 4 LOOP 4 OAKLAND 4 GRAND BOULEVARD 4 OAKLAND 4 OAKLAND 4 OAKLAND 4 OAKLAND 6 OAKLAND 6 OAKLAND 7 OAKLAND 7 OAKLAND 8 OAKLAND 8 OAKLAND 9 OAKLAND | Unverified Unverified Verified Verified Verified Verified Partially Verified Verified Unverified | 3/10/1978 - 2/11/1951 - 4/19/1976 - 4/19/1976 |
| 20-03-227-032-0000 20-03-420-037-0000 17-35-101-030-0000 20-03-214-030-0000 17-16-241-026-0000 17-36-2034-0000 20-03-218-035-0000 17-16-235-022-0000 20-02-103-006-0000 20-02-300-010-0000 17-35-104-010-0000 20-03-406-023-0000 20-03-406-026-0000 20-03-201-035-0000 17-35-101-016-0000 17-35-101-016-0000 17-35-101-016-0000 17-35-101-016-0000 17-35-101-016-0000 20-03-219-05-0000 20-03-219-05-0000 20-03-205-0000 20-03-205-0000 20-03-205-0000 20-03-205-0000 20-03-205-0000 20-03-205-0000 20-03-205-0000 20-03-205-00000 20-03-205-00000 20-03-205-00000 20-03-205-0000000 20-03-205-000000000000000000000000000000 | 4232 S COTTAGE GROVE AVE 4553 S EVANS AVE 3753 S ELLIS AVE 610 E BOWEN AVE 415 S FINANCIAL PL 914 E 38TH ST 614 E 42ND ST 12 W VAN BUREN ST 3941 S ELLIS AVE 4331 S COTTAGE GROVE AVE 3865 S LAKE PARK AVE 736 E 44TH ST 4462 S BERKELEY AVE 744 E 42TH ST 747 E 42TH ST 747 S ELLIS AVE 3757 S ELLIS AVE 3757 S ELLIS AVE 3757 S ELLIS AVE 4734 S INGLESIDE AVE 6031 S WOODLAWN AVE 4739 S COTTAGE GROVE AVE 4616 S CHAMPLAIN AVE 4335 S LANGLEY AVE 4335 S LANGLEY AVE 4335 S LANGLEY AVE 4335 S LANGLEY AVE 4319 E PERSHING RD 710 E 43RD ST 4556 S COTTAGE GROVE AVE 631 E PERSHING RD 710 E 43RD ST 4556 S COTTAGE GROVE AVE 623 E FERSHING RD 634 E 46TH ST 634 S E 43RD ST 839 E 43RD ST | Owned by City | | C1-3 RT-4 DC-16 RT-4 DC-16 RT-5 B1-1 POS-2 RT-4 RT-4 RT-4 RT-4 RT-4 RT-4 RT-4 RT-4 | 4 GRAND BOULEVARD 4 GRAND BOULEVARD 4 OAKLAND 4 GRAND BOULEVARD 4 OAKLAND 4 GRAND BOULEVARD 4 LOOP 4 OAKLAND 4 KENWOOD 4 OAKLAND 4 KENWOOD 4 GRAND BOULEVARD 4 KENWOOD 4 GRAND BOULEVARD 4 GRAND BOULEVARD 4 OAKLAND 4 OAKLAND 4 OAKLAND 4 OAKLAND 6 OAKLAND 6 OAKLAND 7 OAKLAND 7 OAKLAND 7 OAKLAND 7 OAKLAND 8 OAKLAND 9 OAKLAND | Unverified Unverified Verified Verified Verified Partially Verified Verified Unverified Verified Verified Verified | 3/10/1978 - 2/11/1951 - 4/19/1976 - |
| 20-03-227-032-0000 20-03-227-032-0000 17-35-101-030-0000 17-16-241-026-0000 17-16-241-026-0000 17-16-241-026-0000 17-16-235-002-0000 20-03-218-035-0000 20-03-218-035-0000 20-02-103-006-0000 20-02-300-010-0000 20-03-010-0000 20-03-010-0000 20-03-006-023-0000 20-03-219-035-0000 20-03-219-035-0000 17-35-101-016-0000 17-35-101-016-0000 17-35-101-016-0000 17-35-101-016-0000 20-13-2127-0000 20-11-101-013-0000 20-11-101-013-0000 20-13-25-017-0000 20-13-425-017-0000 20-03-425-017-0000 20-03-425-017-0000 20-03-425-017-0000 20-03-425-017-0000 20-03-226-022-0000 20-03-226-022-0000 20-03-226-022-0000 20-03-226-005-0000 20-03-226-005-0000 20-03-226-005-0000 20-03-226-005-0000 20-03-226-005-0000 20-03-226-005-0000 20-03-025-0000 20-03-025-0000 20-03-025-0000 20-03-025-0000 | 4232 S COTTAGE GROVE AVE 4553 S EVANS AVE 3753 S ELUS AVE 610 E BOWEN AVE 415 S FINANCIAL PL 914 E 38TH ST 614 E 42ND ST 12 W VAN BUREN ST 3941 S ELUS AVE 4331 S COTTAGE GROVE AVE 4331 S COTTAGE GROVE AVE 736 E 44TH ST 744E 24 TH ST 744E 24 TH ST 742 E 42ND ST 7723 S ELUS AVE 3755 S ELUS AVE 3755 S ELUS AVE 3756 S LAKE PARK AVE 4734 S INGLESIDE AVE 6135 S T LAWENCE AVE 4734 S INGLESIDE AVE 615 S T LAWRENCE AVE 4615 S T LAWRENCE AVE 4329 S LANGLEY AVE 4335 S LANGLEY AVE 4356 S COTTAGE GROVE AVE 4516 S C HAMPLAIN AVE 4329 S LANGLEY AVE 4526 S COTTAGE GROVE AVE 4536 S COTTAGE GROVE AVE 4556 S COTTAGE GROVE AVE 4556 S COTTAGE GROVE AVE 4526 F PERSHING RD 710 E 43RD ST 4556 S COTTAGE GROVE AVE 722 E PERSHING RD 643 E 43RD ST 18 W VAN BUREN ST | Owned by City | | C1-3 RT-4 DC-16 RT-4 DX-16 RM-5 B1-1 DX-16 RM-5 B1-1 RT-4 RT-4 RT-4 RT-4 RT-4 RT-5 RM-5 RM-5 RM-5 RM-5 RM-5 RM-5 RM-5 RM | 4 GRAND BOULEVARD 4 GRAND BOULEVARD 4 GRAND BOULEVARD 4 OAKLAND 4 GRAND BOULEVARD 4 OAKLAND 6 GRAND BOULEVARD 4 OAKLAND 6 GRAND BOULEVARD 6 OAKLAND 7 OAKLAND 7 OAKLAND 7 OAKLAND 7 OAKLAND 7 OAKLAND 8 OAKLAND 8 OAKLAND 9 OAKLAND | Unverified Unverified Verified Verified Verified Verified Partially Verified Verified Unverified Verified Verified Verified Verified Verified Verified Verified Verified | 3/10/1978 - 2/11/1951 - 4/19/1976 - 4/19/1976 |
| 20-03-227-032-0000 20-03-420-037-0000 17-35-101-030-0000 17-16-241-026-0000 17-16-241-026-0000 17-16-241-026-0000 17-16-241-026-0000 17-16-235-022-0000 20-03-218-035-0000 20-03-218-035-0000 20-03-006-0000 20-03-006-0000 20-03-006-0000 20-03-219-035-0000 17-35-104-011-0000 17-35-101-031-0000 17-35-101-031-0000 17-35-101-031-0000 17-35-101-031-0000 20-11-101-013-0000 20-11-101-013-0000 20-11-101-013-0000 20-03-425-017-0000 20-03-425-017-0000 20-03-425-017-0000 20-03-425-017-0000 20-03-425-017-0000 20-03-425-017-0000 20-03-425-017-0000 20-03-425-017-0000 20-03-425-017-0000 20-03-425-017-0000 20-03-425-017-0000 20-03-425-017-0000 20-03-22-006-0000 20-03-22-006-0000 20-03-22-006-0000 20-03-22-006-0000 20-03-230-025-0000 17-35-104-024-0000 17-35-104-024-0000 | 4232 S COTTAGE GROVE AVE 4553 S EVANS AVE 4553 S EVANS AVE 510 E BOWEN AVE 610 E BOWEN AVE 415 S FINANCIAL PL 914 E 38TH ST 614 E 42ND ST 12 W VAN BUREN ST 3941 S ELUS AVE 4331 S COTTAGE GROVE AVE 4331 S COTTAGE GROVE AVE 4331 S COTTAGE GROVE AVE 736 E 44TH ST 744 E 44TH ST 742 E 42ND ST 3723 S ELUIS AVE 3757 S ELUIS AVE 3756 S LAKE PARK AVE 4734 S INGLESIDE AVE 5031 S WOODLAWN AVE 4739 S COTTAGE GROVE AVE 4615 S ST LAWRENCE AVE 4616 S CHAMPLAIN AVE 4339 S LANGLEY AVE 4335 S LANGLEY AVE 4336 S COTTAGE GROVE AVE 4325 E LERSHING RD 710 E 43RD ST 4556 S COTTAGE GROVE AVE 722 E PERSHING RD 643 E 46TH ST 839 E 43RD ST 18 W VAN BUREN ST 900 E OAKWOOD BLVD | Owned by City | | C1-3 RT-4 DC-16 RT-4 DC-16 RT-5 B1-1 POS-2 RT-4 RT-4 RT-4 RT-4 RT-4 RT-4 RT-5 RM-5 RM-5 RM-5 RT-4 RT-4 RT-4 RM-5 RM-5 RT-4 RT-4 RT-4 RM-5 RT-4 RT-4 RM-5 RT-4 RT-4 RT-4 RT-4 RT-4 RT-4 RT-4 RM-5 RT-4 RT-4 RT-4 RT-4 RT-4 RT-4 RT-4 RT-4 | 4 GRAND BOULEVARD 4 GRAND BOULEVARD 4 GRAND BOULEVARD 4 OAKLAND 4 GRAND BOULEVARD 4 LOOP 4 OAKLAND 4 GRAND BOULEVARD 4 GRAND BOULEVARD 4 LOOP 4 OAKLAND 4 CARAND BOULEVARD 4 GRAND BOULEVARD 4 GRAND BOULEVARD 4 GRAND BOULEVARD 4 GRAND BOULEVARD 4 OAKLAND 4 OAKLAND 4 OAKLAND 4 OAKLAND 4 OAKLAND 4 CARAND BOULEVARD 4 GRAND BOULEVARD 4 GRAN | Unverified Unverified Verified Verified Verified Verified Partially Verified Verified Unverified Verified Unverified | 3/10/1978 - 2/11/1951 - 4/19/1976 - 4/19/1976 |
| 20-03-227-032-0000 20-03-227-032-0000 17-35-101-030-0000 17-36-101-030-0000 17-36-241-026-0000 17-36-241-026-0000 17-36-235-022-0000 20-03-218-035-0000 20-03-218-035-0000 20-03-006-0000 20-03-006-0000 20-03-006-0000 20-03-006-0000 20-03-206-0000 20-03-219-035-0000 17-35-101-031-0000 17-35-101-031-0000 17-35-101-031-0000 17-35-101-031-0000 20-13-121-127-0000 20-13-06-0000 20-03-405-010-0000 20-13-201-050-0000 20-03-405-010-0000 20-03-405-010-0000 20-03-405-010-0000 20-03-201-055-0000 20-03-226-002-0000 20-03-226-002-0000 20-03-226-002-0000 20-03-226-0000 20-03-226-0000 20-03-226-0000 20-03-226-0000 20-03-26-0000 20-03-26-0000 20-03-26-0000 20-03-26-0000 21-6-235-008-0000 21-6-235-008-0000 21-6-235-008-0000 21-13-35-104-024-0000 20-03-01-03-01-0000 | 4232 S COTTAGE GROVE AVE 4553 S EVANS AVE 5353 S EVANS AVE 610 E BOWEN AVE 610 E BOWEN AVE 415 S FINANCIAL PL 914 E 38TH ST 614 E 42ND ST 12 W VAN BUREN ST 3941 S ELLIS AVE 4331 S COTTAGE GROVE AVE 3365 S LAKE PARK AVE 736 E 44TH ST 744 E 44TH ST 724 E 42ND ST 3723 S ELLIS AVE 3755 S LLIS AVE 3755 S LLIS AVE 3755 S LLIS AVE 3755 S LAKE PARK AVE 4734 S INGLESIDE AVE 6015 S T AVE 6015 S T AVENDEN AVE 4739 S COTTAGE GROVE AVE 4329 S LANGLEY AVE 4329 S LANGLEY AVE 4329 S LANGLEY AVE 6316 S CHAMPLAIN AVE 6316 S COTTAGE GROVE AVE 722 E PERSHING RD 710 E 43RD ST 18 W VAN BUREN ST 18 W VAN BUREN ST 900 E OAKWOOD BLVD 3970 S LAKE PARK AVE | Owned by City | | C1-3 RT-4 DC-16 RT-4 DX-16 RT-4 DX-16 B1-1 POS-2 RT-4 RT-4 RT-4 RT-4 RT-4 RT-4 RT-5 RT-5 RT-5 RT-5 RT-6 RT-7 RT-7 RT-7 RT-7 RT-1 RT-1 RT-1 RT-1 RT-1 RT-1 RT-1 RT-1 | 4 GRAND BOULEVARD 4 GRAND BOULEVARD 4 OAKLAND 4 GRAND BOULEVARD 4 OAKLAND 4 GRAND BOULEVARD 4 LOOP 4 OAKLAND 4 KENWOOD 4 OAKLAND 4 KENWOOD 4 GRAND BOULEVARD 4 KENWOOD 4 GRAND BOULEVARD 4 KENWOOD 5 GRAND BOULEVARD 6 GRAND BOULEVARD 7 OAKLAND 7 OAKLAND 7 OAKLAND 8 OAKLAND 8 OAKLAND 9 OAKLAND | Unverified Unverified Verified Verified Verified Verified Partially Verified Verified Unverified | 3/10/1978 - 2/11/1951 - 4/19/1976 - 4/19/1976 |
| 20-03-227-032-0000 20-03-227-032-0000 17-35-101-030-0000 17-16-241-026-0000 17-16-241-026-0000 17-16-241-026-0000 17-16-235-022-0000 20-03-218-035-0000 20-02-103-006-0000 20-02-300-010-0000 20-02-300-010-0000 20-02-300-010-0000 20-03-306-023-0000 20-03-219-035-0000 17-35-104-011-031-0000 17-35-101-011-010000 17-35-101-011-0000 20-13-101-011-0000 20-13-21-011-010-0000 20-13-25-010-0000 20-13-25-010-0000 20-13-05-0000 20-03-425-017-0000 20-03-426-017-0000 20-03-226-022-0000 20-03-226-022-0000 20-03-226-022-0000 20-03-226-025-0000 20-03-226-025-0000 20-03-226-025-0000 20-03-226-025-0000 20-03-226-025-0000 20-03-25-0000 20-03-25-00000 20-03-25-0000 20-03-25-0000 20-03-25-00000 20-03-25-00000 20-03-25-00000 20-03-25-00000 20-03-25-00000 20-03-25-00000 20-03-25-00000 20-03-25-00000 20-03-210-035-00000 20-03-210-035-00000 20-03-210-035-00000 20-03-100-050-00000 20-03-100-00000 20-03-100-000000 20-03-100-000000000000000000000000000000 | 4232 S COTTAGE GROVE AVE 4553 S EVANS AVE 3753 S ELUS AVE 610 E BOWEN AVE 415 S FINANCIAL PL 914 E 38TH ST 614 E 42ND ST 12 W VAN BUREN ST 3941 S ELUS AVE 4331 S COTTAGE GROVE AVE 4331 S COTTAGE GROVE AVE 736 E 44TH ST 744E 24 TH ST 744E 24 TH ST 744 E 44TH ST 744 E 44TH ST 744 E 44TH ST 744 E 44TH ST 743 S ELUS AVE 3755 S ELUS AVE 3755 S ELUS AVE 3755 S ELUS AVE 4734 S INGLESIDE AVE 6438 S LAKE PARK AVE 4734 S INGLESIDE AVE 6438 S ST LAWRENCE AVE 6461 S C HAMPLAIN AVE 4329 S LANGLEY AVE 4335 S LANGLEY AVE 4335 S LANGLEY AVE 4335 S LANGLEY AVE 4356 S COTTAGE GROVE AVE 4361 S CHAMPLAIN AVE 4375 S ELUS ST 4556 S COTTAGE GROVE AVE 6438 S LANGLEY AVE 6448 S LANGLEY AVE 6458 S LANGLEY AVE 6458 S LANGLEY AVE 6468 S CHAWNOOD BLVD 6478 S LANGLEY AVE 64 | Owned by City | | C1-3 RT-4 DC-16 RT-4 DX-16 RT-5 B1-1 DX-16 RT-5 B1-1 POS-2 RT-4 RT-4 RT-4 RT-4 RT-4 RT-4 RT-5 RM-5 RM-5 RM-5 RM-5 RM-5 RM-5 RM-5 RM | 4 GRAND BOULEVARD 4 GRAND BOULEVARD 4 OAKLAND 4 GRAND BOULEVARD 4 OAKLAND 6 GRAND BOULEVARD 4 OAKLAND 6 GRAND BOULEVARD 6 GRAND BOULEVARD 7 OAKLAND 7 OAKLAND 7 OAKLAND 7 OAKLAND 7 OAKLAND 8 OAKLAND 9 OAKLAND | Unverified Unverified Verified Verified Verified Verified Verified Verified Verified Verified Unverified | 3/10/1978 - 2/11/1951 - 4/19/1976 - 4/19/1976 |
| 20-03-227-032-0000 20-03-420-037-0000 17-35-101-030-0000 17-16-241-026-0000 17-16-241-026-0000 17-16-241-026-0000 17-16-235-022-0000 20-03-218-035-0000 20-03-208-010-0000 20-03-300-010-0000 20-03-300-010-0000 20-03-300-010-0000 20-03-218-035-0000 20-03-219-035-0000 20-03-219-035-0000 17-35-101-011-01000 20-03-219-035-0000 20-11-101-015-0000 20-11-101-017-0000 20-11-101-017-0000 20-03-425-017-0000 20-03-425-017-0000 20-03-425-017-0000 20-03-425-017-0000 20-03-425-017-0000 20-03-425-017-0000 20-03-425-017-0000 20-03-425-017-0000 20-03-425-017-0000 20-03-425-017-0000 20-03-26-025-0000 20-03-26-025-0000 20-03-26-035-0000 20-03-26-005-0000 20-03-26-005-0000 20-03-26-005-0000 20-03-26-005-0000 20-03-26-005-0000 20-03-26-005-0000 20-03-21-003-31-00000 20-03-21-008-0000 20-03-21-008-0000 20-03-21-008-0000 20-03-21-008-0000 20-03-21-008-0000 20-03-21-008-0000 | 4232 S COTTAGE GROVE AVE 4553 S EVANS AVE 4553 S EVANS AVE 510 E BOWEN AVE 610 E BOWEN AVE 415 S FINANCIAL PL 914 E 38TH ST 614 E 42ND ST 12 W VAN BUREN ST 3941 S ELUS AVE 4331 S COTTAGE GROVE AVE 4331 S COTTAGE GROVE AVE 4331 S COTTAGE GROVE AVE 736 E 44TH ST 4462 S BERKELEY AVE 744 E 44TH ST 724 E 42ND ST 3723 S ELUIS AVE 3757 S ELUIS AVE 3756 S LAKE PARK AVE 4734 S INGLESIDE AVE 5031 S WOODLAWN AVE 4739 S COTTAGE GROVE AVE 4615 S ST LAWRENCE AVE 4615 S ST LAWRENCE AVE 4335 S LANGLEY AVE 4336 S COTTAGE GROVE AVE 4336 S COTTAGE GROVE AVE 4336 S LANGLEY AVE 4338 S LANGLEY AVE 4349 S D REVEREL BLVD 622 E BOWEN AVE | Owned by City | | C1-3 RT-4 DC-16 RT-4 DC-16 RT-4 DX-16 RM-5 B1-1 POS-2 RT-4 RT-4 RT-4 RT-4 RM-5 RM-5 RM-5 RM-5 RM-5 RT-4 RT-4 RT-4 RT-4 RM-5 RM-5 RT-4 RT-4 RT-4 RT-4 RM-5 RM-5 RT-4 RT-4 RT-4 RT-4 RT-4 RT-4 RT-4 RT-5 RM-5 RT-4 RT-4 RT-4 RT-4 RT-4 RT-4 RT-4 RT-4 | 4 GRAND BOULEVARD 4 GRAND BOULEVARD 4 ORAND BOULEVARD 4 OAKLAND 4 GRAND BOULEVARD 4 LOOP 4 OAKLAND 4 GRAND BOULEVARD 4 ICOP 4 OAKLAND 4 KENWOOD 4 GRAND BOULEVARD 4 OAKLAND 4 OAKLAND 4 OAKLAND 4 OAKLAND 6 GRAND BOULEVARD 7 OAKLAND 8 OAKLAND 9 OAKLAND | Unverified Unverified Verified Verified Verified Verified Partially Verified Verified Unverified | 3/10/1978 - 2/11/1951 - 4/19/1976 - 4/19/1976 |
| 20-03-227-032-0000 20-03-227-032-0000 17-35-101-030-0000 17-16-241-026-0000 17-16-241-026-0000 17-16-241-026-0000 17-35-102-034-0000 20-03-218-035-0000 20-02-103-006-0000 20-02-103-006-0000 20-02-300-010-0000 20-03-406-023-0000 20-03-406-023-0000 20-03-219-035-0000 20-03-219-035-0000 17-35-101-016-0000 17-35-101-016-0000 17-35-101-010-0000 20-11-121-217-0000 20-11-121-217-0000 20-11-100-017-0000 20-03-425-002-0000 20-03-425-002-0000 20-03-226-0000 20-03-226-0000 20-03-226-0000 20-03-226-0000 20-03-226-00000 20-03-226-00000 20-03-226-00000 20-03-226-00000 20-03-226-00000 20-03-226-00000 20-03-226-00000 20-03-226-00000 20-03-226-00000 20-03-226-00000 20-03-226-00000 20-03-226-00000 20-03-226-00000 20-03-226-00000 20-03-226-00000 20-03-226-00000 20-03-210-03-0000 20-03-210-03-0000 20-03-210-03-0000 20-03-210-03-0000 20-03-210-03-0000 20-03-210-03-0000 20-03-210-03-0000 20-03-210-03-0000 20-03-210-03-0000 20-03-210-03-0000 20-03-210-03-0000 20-03-210-03-0000 20-03-210-03-0000 20-03-210-03-0000 20-03-210-03-0000 | 4232 S COTTAGE GROVE AVE 4553 S EVANS AVE 5353 S EVANS AVE 610 E BOWEN AVE 610 E BOWEN AVE 415 S FINANCIAL PL 914 E 38TH ST 614 E 42ND ST 12 W VAN BUREN ST 3941 S ELLIS AVE 4331 S COTTAGE GROVE AVE 3365 S LAKE PARK AVE 736 E 44TH ST 744 E 44TH ST 744 E 44TH ST 742 E 42ND ST 7372 S ELLIS AVE 3755 S ELLIS AVE 3755 S ELLIS AVE 3755 S LAKE PARK AVE 4734 S INGLESIDE AVE 615 S ST LAWENDE AVE 6415 S ST LAWENCE AVE 6416 S CHAMPLAIN AVE 4329 S LANGLEY AVE 651 E PERSHING RD 710 E 43RD ST 710 E 43RD ST 18 W VAN BUREN ST 18 W VAN BUREN ST 18 W VAN BUREN ST 1900 E OAKWOOD BLVD 3970 S LAKE PARK AVE 4249 S OREKELEY AVE 4249 S OREKELEY AVE 4320 ST 18 W VAN BUREN ST 1900 E OAKWOOD BLVD 3970 S LAKE PARK AVE 4249 S OREKELE BUVD 622 E BOWEN AVE 4249 S OREKELE BUVD 622 E BOWEN AVE | Owned by City | | C1-3 RT-4 DC-16 RT-4 DX-16 RM-5 RT-4 DX-16 RM-5 B1-1 PDS-2 RT-4 RT-4 RT-4 RT-4 RT-4 RM-5 RM-5 RM-5 RM-5 RM-5 RM-5 RM-5 RM-5 | 4 GRAND BOULEVARD 4 GRAND BOULEVARD 4 OAKLAND 4 GRAND BOULEVARD 4 OAKLAND 4 GRAND BOULEVARD 4 LOOP 4 OAKLAND 4 KENWOOD 4 OAKLAND 4 KENWOOD 5 GRAND BOULEVARD 4 GRAND BOULEVARD 4 GRAND BOULEVARD 5 GRAND BOULEVARD 6 GRAND BOULEVARD 7 OAKLAND 7 OAKLAND 7 OAKLAND 8 OAKLAND 8 OAKLAND 9 OAKLAND 9 OAKLAND 9 OAKLAND 9 OAKLAND 1 OAKLAND 1 OAKLAND 1 OAKLAND 1 GRAND BOULEVARD 1 OAKLAND 1 OAKLAND 1 OAKLAND 1 OAKLAND 1 OAKLAND 1 GRAND BOULEVARD 1 OAKLAND 1 OAKLAND 1 GRAND BOULEVARD 1 OAKLAND 1 OAKLAND 1 GRAND BOULEVARD | Unverified Unverified Verified Verified Verified Verified Partially Verified Verified Unverified | 3/10/1978 - 2/11/1951 - 4/19/1976 - 4/19/1976 |
| 20-03-227-032-0000 20-03-420-037-0000 17-35-101-030-0000 17-16-241-026-0000 17-16-241-026-0000 17-16-241-026-0000 17-16-235-022-0000 20-03-218-035-0000 20-03-208-010-0000 20-03-300-010-0000 20-03-300-010-0000 20-03-300-010-0000 20-03-218-035-0000 20-03-219-035-0000 20-03-219-035-0000 17-35-101-011-01000 20-03-219-035-0000 20-11-101-015-0000 20-11-101-017-0000 20-11-101-017-0000 20-03-425-017-0000 20-03-425-017-0000 20-03-425-017-0000 20-03-425-017-0000 20-03-425-017-0000 20-03-425-017-0000 20-03-425-017-0000 20-03-425-017-0000 20-03-425-017-0000 20-03-425-017-0000 20-03-26-025-0000 20-03-26-025-0000 20-03-26-035-0000 20-03-26-005-0000 20-03-26-005-0000 20-03-26-005-0000 20-03-26-005-0000 20-03-26-005-0000 20-03-26-005-0000 20-03-21-003-31-00000 20-03-21-008-0000 20-03-21-008-0000 20-03-21-008-0000 20-03-21-008-0000 20-03-21-008-0000 20-03-21-008-0000 | 4232 S COTTAGE GROVE AVE 4553 S EVANS AVE 4553 S EVANS AVE 510 E BOWEN AVE 610 E BOWEN AVE 415 S FINANCIAL PL 914 E 38TH ST 614 E 42ND ST 12 W VAN BUREN ST 3941 S ELUS AVE 4331 S COTTAGE GROVE AVE 4331 S COTTAGE GROVE AVE 4331 S COTTAGE GROVE AVE 736 E 44TH ST 4462 S BERKELEY AVE 744 E 44TH ST 724 E 42ND ST 3723 S ELUIS AVE 3757 S ELUIS AVE 3756 S LAKE PARK AVE 4734 S INGLESIDE AVE 5031 S WOODLAWN AVE 4739 S COTTAGE GROVE AVE 4615 S ST LAWRENCE AVE 4615 S ST LAWRENCE AVE 4335 S LANGLEY AVE 4336 S COTTAGE GROVE AVE 4336 S COTTAGE GROVE AVE 4336 S LANGLEY AVE 4338 S LANGLEY AVE 4349 S D REVEREL BLVD 622 E BOWEN AVE | Owned by City | | C1-3 RT-4 DC-16 RT-4 DC-16 RT-4 DX-16 RM-5 B1-1 POS-2 RT-4 RT-4 RT-4 RT-4 RM-5 RM-5 RM-5 RM-5 RM-5 RT-4 RT-4 RT-4 RT-4 RM-5 RM-5 RT-4 RT-4 RT-4 RT-4 RM-5 RM-5 RT-4 RT-4 RT-4 RT-4 RT-4 RT-4 RT-4 RT-5 RM-5 RT-4 RT-4 RT-4 RT-4 RT-4 RT-4 RT-4 RT-4 | 4 GRAND BOULEVARD 4 GRAND BOULEVARD 4 ORAND BOULEVARD 4 OAKLAND 4 GRAND BOULEVARD 4 LOOP 4 OAKLAND 4 GRAND BOULEVARD 4 ICOP 4 OAKLAND 4 KENWOOD 4 GRAND BOULEVARD 4 OAKLAND 4 OAKLAND 4 OAKLAND 4 OAKLAND 6 GRAND BOULEVARD 7 OAKLAND 8 OAKLAND 9 OAKLAND | Unverified Unverified Verified Verified Verified Verified Partially Verified Verified Unverified | 3/10/1978 - 2/11/1951 - 4/19/1976 - 4/19/1976 |

| 20-02-315-011-0000 | 4616 S DREXEL BLVD | Owned by City - | RM-5 | 4 KENWOOD | Unverified | - |
|--------------------------------------------------------------------------------------|--------------------------------------------------------------------------------------|-------------------------------------------------------|----------------------|-----------------------------------------------------|----------------------------------------|--------------|
| 20-02-102-009-0000 | 3977 S DREXEL BLVD | Owned by City - | B3-3 | 4 OAKLAND | Unverified | |
| 20-02-102-017-0000 | 836 E 40TH ST | Owned by City - | RM-5 | 4 OAKLAND | Unverified | |
| 20-02-307-021-0000 20-02-113-022-0000 | 4441 S ELLIS AVE 4143 S DREXEL BLVD | Owned by City - | RT-4 RM-5 | 4 KENWOOD 4 OAKLAND | Unverified Unverified | - |
| | | Owned by City - | | | | - |
| 17-35-101-014-0000 17-35-101-021-0000 | 3717 S ELLIS AVE 3735 S ELLIS AVE | Owned by City - Owned by City - | RM-5 RM-5 | 4 OAKLAND 4 OAKLAND | Unverified Unverified | |
| 20-03-223-024-0000 | 534 E 43RD ST | Owned by City - | RT-4 | 4 GRAND BOULEVARD | Unverified | _ |
| 17-35-101-024-0000 | 3818 S ELLIS AVE | Owned by City - | PD 840 | 4 OAKLAND | Unverified | _ |
| 17-35-101-073-0000 | 3764 S LAKE PARK AVE | Owned by City - | RM-5 | 4 OAKLAND | Unverified | _ |
| 20-11-216-063-0000 | 4800 S LAKE PARK AVE | Owned by City - | PD 61 | 4 KENWOOD | Unverified | |
| 20-10-226-048-0000 | 710 E 50TH PL | Owned by City - | RM-5 | 4 GRAND BOULEVARD | Unverified | |
| 20-11-100-016-0000 | 4735 S COTTAGE GROVE AVE | Owned by City - | RM-5 | 4 KENWOOD | Unverified | |
| 20-03-208-010-0000 | 743 E OAKWOOD BLVD | Owned by City - | RM-5 | 4 GRAND BOULEVARD | Unverified | |
| 17-16-235-029-0000 | 333 S PLYMOUTH CT | Owned by City Y | DX-16 | 4 LOOP | Partially Verified | |
| 20-02-120-006-0000 | 4245 S DREXEL BLVD | Owned by City - | RM-5 | 4 OAKLAND | Verified | 1/9/1987 - |
| 17-34-122-036-0000 | 3405 S GILES AVE | Owned by City - | RS-3 | 4 DOUGLAS | Verified | 11/18/1992 - |
| 20-02-106-040-0000 | 4043 S DREXEL BLVD | Owned by City - | RM-5 | 4 OAKLAND | Verified | 8/23/1977 - |
| 20-03-211-030-0000 | 4012 S COTTAGE GROVE AVE | Owned by City - | C1-3 | 4 GRAND BOULEVARD 4 LOOP | Verified | 12/27/1978 - |
| 17-15-308-021-0000 17-15-308-022-0000 | 1136 S WABASH AVE 1146 S WABASH AVE | Owned by City - Owned by City - | PD 1326 PD 1326 | 4 LOOP 4 LOOP | Unverified Unverified | - |
| 20-02-106-016-0000 | 853 E 40TH ST | Owned by City - | RM-5 | 4 OAKLAND | Verified | 5/20/1997 - |
| 20-02-103-041-0000 | 3928 S LAKE PARK AVE | Owned by City - | B3-3 | 4 OAKLAND | Unverified | |
| 17-35-103-002-0000 | 857 E PERSHING RD | Owned by City - | RM-5 | 4 OAKLAND | Unverified | _ |
| 20-03-214-027-0000 | 604 E BOWEN AVE | Owned by City - | RT-4 | 4 GRAND BOULEVARD | Unverified | |
| 20-03-225-022-0000 | 626 E 43RD ST | Owned by City - | RT-4 | 4 GRAND BOULEVARD | Unverified | |
| 17-35-104-007-0000 | 3859 S LAKE PARK AVE | Owned by City - | RM-5 | 4 OAKLAND | Unverified | |
| 17-35-104-008-0000 | 3861 S LAKE PARK AVE | Owned by City - | RM-5 | 4 OAKLAND | Unverified | |
| 20-02-102-011-0000 | 3981 S DREXEL BLVD | Owned by City - | B3-3 | 4 OAKLAND | Unverified | |
| 20-02-102-030-0000 | 3984 S ELLIS AVE | Owned by City - | RM-5 | 4 OAKLAND | Unverified | |
| 20-03-211-022-0000 | 753 E 40TH ST | Owned by City - | RM-5 | 4 GRAND BOULEVARD | Unverified | - |
| 20-03-211-023-0000 | 755 E 40TH ST | Owned by City - | RM-5 | 4 GRAND BOULEVARD | Unverified | - |
| 20-02-114-017-0000 | 1032 E 41ST ST | Owned by City - | RM-5 | 4 OAKLAND | Unverified | |
| 20-02-312-017-0000 | 4508 S ELLIS AVE | Owned by City - | RT-4 | 4 KENWOOD | Unverified | - |
| 20-02-312-042-0000 20-02-117-039-0000 | 4552 S ELLIS AVE 4156 S LAKE PARK AVE | Owned by City - Owned by City - | RT-4 RM-5 | 4 KENWOOD 4 OAKLAND | Unverified Unverified | - |
| 17-35-101-006-0000 | 3711 S ELLIS AVE | Owned by City - | RM-5 | 4 OAKLAND | Unverified | |
| 17-35-101-005-0000 | 3721 S ELLIS AVE | Owned by City - | RM-5 | 4 OAKLAND | Unverified | |
| 20-02-404-072-0000 | 4555 S LAKE PARK AVE | Owned by City - | RM-5 | 4 KENWOOD | Unverified | _ |
| 20-11-100-020-0000 | 4757 S COTTAGE GROVE AVE | Owned by City - | RM-5 | 4 KENWOOD | Unverified | _ |
| 20-10-217-028-0000 | 4914 S FORRESTVILLE AVE | Owned by City - | RM-5 | 4 GRAND BOULEVARD | Unverified | |
| 20-10-218-009-0000 | 4927 S FORRESTVILLE AVE | Owned by City - | RM-5 | 4 GRAND BOULEVARD | Unverified | |
| 20-10-218-011-0000 | 4939 S FORRESTVILLE AVE | Owned by City - | RM-5 | 4 GRAND BOULEVARD | Unverified | |
| 20-10-211-007-0000 | 4823 S ST LAWRENCE AVE | Owned by City - | RM-5 | 4 GRAND BOULEVARD | Unverified | |
| 20-10-214-033-0000 | 4836 S COTTAGE GROVE AVE | Owned by City - | C2-3 | 4 GRAND BOULEVARD | Unverified | |
| 20-03-201-066-0000 | 3920 S LANGLEY AVE | Owned by City - | B3-3 | 4 GRAND BOULEVARD | Unverified | |
| 17-27-306-079-0000 | 300 E 29TH ST | Owned by City Y | RT-4 | 4 DOUGLAS | Verified | 2/6/1917 - |
| 20-03-425-032-0000 | 4644 S CHAMPLAIN AVE | Owned by City - | B1-1 | 4 GRAND BOULEVARD | Unverified | - |
| 20-03-225-031-0000 | 4212 S LANGLEY AVE | Owned by City - | RT-4 | 4 GRAND BOULEVARD | Unverified | |
| 20-02-303-007-0000 | 4317 S BERKELEY AVE | Owned by City - | RT-4 | 4 KENWOOD | Partially Verified | 8/22/1977 - |
| 20-02-121-013-0000 | 1014 E 43RD ST | Owned by City - | B3-3 | 4 OAKLAND | Verified | 10/7/1997 - |
| 20-02-302-002-0000 20-02-313-064-0000 | 4309 S ELLIS AVE | Owned by City - Owned by City - | B3-3 RT-4 | 4 KENWOOD | Verified Verified | 9/26/1991 - |
| 20-02-313-064-0000 | 4515 S ELLIS AVE 817 E 40TH ST | | C1-3 | 4 KENWOOD 4 OAKLAND | Unverified | 5/12/1982 - |
| 20-02-105-012-0000 | 4010 S DREXEL BLVD | Owned by City - Owned by City - | RM-5 | 4 OAKLAND | Unverified | |
| 20-02-103-013-0000 | 4519 S COTTAGE GROVE AVE | Owned by City - | B1-5 | 4 KENWOOD | Unverified | |
| 20-03-214-031-0000 | 612 E BOWEN AVE | Owned by City - | RT-4 | 4 GRAND BOULEVARD | Unverified | |
| 20-03-224-051-0000 | 620 E 43RD ST | Owned by City - | RT-4 | 4 GRAND BOULEVARD | Unverified | _ |
| 20-02-400-011-0000 | 4337 S LAKE PARK AVE | Owned by City - | B3-3 | 4 KENWOOD | Unverified | _ |
| 20-02-305-002-0000 | 4421 S COTTAGE GROVE AVE | Owned by City - | B1-1 | 4 KENWOOD | Unverified | |
| 20-03-219-009-0000 | 4151 S LANGLEY AVE | Owned by City - | RT-4 | 4 GRAND BOULEVARD | Unverified | |
| 20-03-219-026-0000 | 708 E 42ND ST | Owned by City - | RT-4 | 4 GRAND BOULEVARD | Unverified | |
| 20-02-307-059-0000 | 4448 S BERKELEY AVE | Owned by City - | RT-4 | 4 KENWOOD | Verified | 9/25/1989 - |
| 20-02-113-020-0000 | 4135 S DREXEL BLVD | Owned by City - | RM-5 | 4 OAKLAND | Unverified | - |
| 17-34-410-032-0000 | 3622 S LAKE PARK AVE | Owned by City - | RM-5 | 4 OAKLAND | Unverified | - |
| 20-02-119-009-0000 | 817 E 42ND PL | Owned by City - | RM-5 | 4 OAKLAND | Unverified | - |
| 17-35-101-010-0000 20-03-402-036-0000 | 753 E 37TH ST 548 E 44TH ST | Owned by City - Owned by City - | RM-5 RT-4 | 4 OAKLAND 4 GRAND BOULEVARD | Unverified Verified | 1/13/1995 - |
| 20-03-223-027-0000 | 542 E 43RD ST | Owned by City - | RT-4 | 4 GRAND BOULEVARD | Unverified | 1/13/1393 |
| 20-10-203-006-0000 | 621 E 47TH ST | Owned by City - | B1-1 | 4 GRAND BOULEVARD | Unverified | - |
| 20-10-218-010-0000 | 4935 S FORRESTVILLE AVE | Owned by City - | RM-5 | 4 GRAND BOULEVARD | Unverified | _ |
| 20-10-230-007-0000 | 558 E 51ST ST | Owned by City - | PD 141 | 4 GRAND BOULEVARD | Unverified | |
| 20-11-100-015-0000 | 4727 S COTTAGE GROVE AVE | Owned by City - | B1-1 | 4 KENWOOD | Unverified | |
| 20-11-100-018-0000 | 4743 S COTTAGE GROVE AVE | Owned by City - | RM-5 | 4 KENWOOD | Unverified | |
| 20-03-210-055-0000 | 620 E 41ST ST | Owned by City - | RT-4 | 4 GRAND BOULEVARD | Unverified | |
| 20-02-311-014-0000 | 4516 S DREXEL BLVD | Owned by City - | RM-5 | 4 KENWOOD | Partially Verified | 5/16/2007 - |
| 17-35-104-023-0000 | 3903 S LAKE PARK AVE 4605 S CHAMPLAIN AVE | Owned by City - | RM-5 | 4 OAKLAND | , | - |
| 20-03-426-003-0000 20-03-426-025-0000 | 4620 S LANGLEY AVE | Owned by City - | RT-4 RT-4 | 4 GRAND BOULEVARD 4 GRAND BOULEVARD | Unverified Unverified | - |
| 20-03-420-023-0000 | 3927 S VINCENNES AVE | Owned by City - Owned by City - | RM-5 | 4 GRAND BOULEVARD | Unverified | |
| 20-03-420-016-0000 | 4547 S EVANS AVE | Owned by City - | RT-4 | 4 GRAND BOULEVARD | Unverified | _ |
| 20-03-425-014-0000 | 4608 S CHAMPLAIN AVE | Owned by City - | RT-4 | 4 GRAND BOULEVARD | Verified | 2/3/1975 - |
| 17-35-101-022-0000 | 3737 S ELLIS AVE | Owned by City - | RM-5 | 4 OAKLAND | Verified | 2/21/1997 - |
| 20-02-313-062-0000 | 4515 S ELLIS AVE | Owned by City - | RT-4 | 4 KENWOOD | Verified | 5/12/1982 - |
| 20-10-218-034-0000 | 4954 S ST LAWRENCE AVE | Owned by City - | RM-5 | 4 GRAND BOULEVARD | Verified | 10/27/1976 - |
| 20-03-426-006-0000 | 4609 S CHAMPLAIN AVE | Owned by City - | RT-4 | 4 GRAND BOULEVARD | Verified | 10/27/1981 - |
| 17-35-101-008-0000 | 749 E 37TH ST | Owned by City - | RM-5 | 4 OAKLAND | Verified | 8/6/2008 - |
| 20-02-106-015-0000 | 851 E 40TH ST | Owned by City - | RM-5 | 4 OAKLAND | Partially Verified | - |
| 20-02-103-030-0000 | 3962 S LAKE PARK AVE | Owned by City - | RM-5 | 4 OAKLAND | Unverified | - |
| 20-02-308-039-0000 | 4444 S GREENWOOD AVE | Owned by City - | RT-4 | 4 KENWOOD | Unverified | - |
| 20-02-307-067-0000 | 4466 S BERKELEY AVE 535 E 42ND PL | Owned by City - Owned by City - | RT-4 RT-4 | 4 KENWOOD 4 GRAND BOULEVARD | Unverified Unverified | - |
| 20-03-223-015-0000 20-02-117-017-0000 | 4155 S BERKELEY AVE | Owned by City - Owned by City - | R1-4 RM-5 | 4 OAKLAND | Unverified | - |
| 20-02-117-017-0000 | 4166 S LAKE PARK AVE | Owned by City - | RM-5 | 4 OAKLAND | Unverified | - |
| 20-02-303-028-0000 | 4308 S GREENWOOD AVE | Owned by City - | RM-5 | 4 KENWOOD | Unverified | _ |
| | 3709 S ELLIS AVE | Owned by City - | RM-5 | 4 OAKLAND | Unverified | _ |
| 17-35-101-005-0000 | | | RT-4 | 4 GRAND BOULEVARD | Unverified | |
| 20-03-223-035-0000 | 4246 S ST LAWRENCE AVE | Owned by City - | | T GIVIND DOOLL TIME | Onvermed | |
| | | Owned by City - | B1-1 | 4 GRAND BOULEVARD | Unverified | - |
| 20-03-223-035-0000 20-10-203-001-0000 20-10-203-003-0000 | 4246 S ST LAWRENCE AVE 601 E 47TH ST 609 E 47TH ST | Owned by City - Owned by City - | B1-1 B1-1 | 4 GRAND BOULEVARD 4 GRAND BOULEVARD | Unverified Unverified | |
| 20-03-223-035-0000 20-10-203-001-0000 20-10-203-003-0000 20-11-100-021-0000 | 4246 S ST LAWRENCE AVE 601 E 47TH ST 609 E 47TH ST 4759 S COTTAGE GROVE AVE | Owned by City - Owned by City - Owned by City - | B1-1 B1-1 RM-5 | 4 GRAND BOULEVARD 4 GRAND BOULEVARD 4 KENWOOD | Unverified Unverified Unverified | |
| 20-03-223-035-0000 20-10-203-001-0000 20-10-203-003-0000 | 4246 S ST LAWRENCE AVE 601 E 47TH ST 609 E 47TH ST | Owned by City - Owned by City - | B1-1 B1-1 | 4 GRAND BOULEVARD 4 GRAND BOULEVARD | Unverified Unverified | |

| 20-03-405-005-0000 | 4317 S LANGLEY AVE | Owned by City | - | RT-4 | 4 GRAND BOULEVARD | Unverified | - |
|------------------------------------------|-----------------------------------------------------|--------------------------------|---|--------------|--------------------------------|------------------------------------------|--------------|
| 20-03-426-035-0000 | 634 E 47TH ST | Owned by City | - | B1-1 | 4 GRAND BOULEVARD | Partially Verified | 5/18/1999 - |
| 20-03-427-028-0000 | 4636 S EVANS AVE | Owned by City | - | RT-4 | 4 GRAND BOULEVARD | Verified | 3/31/1999 - |
| 20-03-419-035-0000 | 658 E 46TH ST | Owned by City | - | RT-4 | 4 GRAND BOULEVARD | Unverified | - |
| 20-03-226-054-0000 | 700 E 43RD ST | Owned by City | - | RT-4 | 4 GRAND BOULEVARD | Unverified | - |
| 20-03-202-004-0000 | 714 E PERSHING RD | Owned by City | - | PD 840 | 4 OAKLAND | Partially Verified | - |
| 20-02-313-063-0000 | 4515 S ELLIS AVE | Owned by City | - | RT-4 | 4 KENWOOD | Verified | 5/12/1982 - |
| 17-35-104-004-0000 | 3835 S LAKE PARK AVE | Owned by City | - | RM-5 | 4 OAKLAND | Unverified | - |
| 17-35-104-005-0000 | 3839 S LAKE PARK AVE | Owned by City | - | RM-5 | 4 OAKLAND | Unverified | - |
| 20-02-106-014-0000 | 849 E 40TH ST | Owned by City | - | RM-5 | 4 OAKLAND | Verified | 11/23/1981 - |
| 20-03-224-035-0000 | 4210 S CHAMPLAIN AVE | Owned by City | - | RT-4 | 4 GRAND BOULEVARD | Unverified | - |
| 20-03-224-037-0000 | 4216 S CHAMPLAIN AVE | Owned by City | - | RT-4 | 4 GRAND BOULEVARD | Unverified | - |
| 20-02-300-009-0000 | 4325 S COTTAGE GROVE AVE | Owned by City | - | B1-1 | 4 KENWOOD | Unverified | - |
| 17-34-312-080-0000 | 3648 S DR MARTIN LUTHER KING JR DR | Owned by City | - | RM-5 | 4 DOUGLAS | Unverified | - |
| 20-03-218-030-0000 | 604 E 42ND ST | Owned by City | - | RT-4 | 4 GRAND BOULEVARD | Unverified | - |
| 20-03-406-024-0000 | 738 E 44TH ST | Owned by City | - | RT-4 | 4 GRAND BOULEVARD | Unverified | _ |
| 20-02-113-021-0000 | 4139 S DREXEL BLVD | Owned by City | - | RM-5 | 4 OAKLAND | Unverified | _ |
| 20-02-113-023-0000 | 4133 S DREXEL BLVD | Owned by City | - | RM-5 | 4 OAKLAND | Unverified | _ |
| 20-03-211-021-0000 | 751 E 40TH ST | Owned by City | _ | RM-5 | 4 GRAND BOULEVARD | Unverified | |
| 20-03-403-014-0000 | 4339 S ST LAWRENCE AVE | Owned by City | _ | RT-4 | 4 GRAND BOULEVARD | Verified | 6/30/1999 - |
| 17-35-101-004-0000 | 3707 S ELLIS AVE | Owned by City | _ | RM-5 | 4 OAKLAND | Unverified | - |
| 17-35-101-017-0000 | 3725 S ELLIS AVE | Owned by City | - | RM-5 | 4 OAKLAND | Unverified | _ |
| 20-03-223-030-0000 | 4236 S ST LAWRENCE AVE | Owned by City | - | RT-4 | 4 GRAND BOULEVARD | Unverified | _ |
| 17-35-101-025-0000 | 3743 S ELLIS AVE | Owned by City | - | RM-5 | 4 OAKLAND | Unverified | _ |
| 20-10-203-002-0000 | 607 E 47TH ST | Owned by City | _ | B1-1 | 4 GRAND BOULEVARD | Unverified | |
| 20-10-203-018-0000 | 4749 S ST LAWRENCE AVE | Owned by City | _ | RM-5 | 4 GRAND BOULEVARD | Unverified | _ |
| 20-10-218-001-0000 | 4903 S FORRESTVILLE AVE | Owned by City | _ | RM-5 | 4 GRAND BOULEVARD | Unverified | |
| 20-11-216-003-0000 | 4720 S LAKE PARK AVE | Owned by City | _ | PD 62 | 4 KENWOOD | Unverified | |
| 20-10-226-038-0000 | 730 E 50TH PL | Owned by City | - | RM-5 | 4 GRAND BOULEVARD | Unverified | _ |
| 20-10-212-001-0000 | 4801 S CHAMPLAIN AVE | Owned by City | _ | RM-5 | 4 GRAND BOULEVARD | Unverified | |
| 20-10-213-032-0000 | 4828 S EVANS AVE | Owned by City | _ | RM-5 | 4 GRAND BOULEVARD | Unverified | _ |
| 20-10-214-004-0000 | 4810 S COTTAGE GROVE AVE | Owned by City | _ | C2-3 | 4 GRAND BOULEVARD | Unverified | _ |
| 20-10-214-031-0000 | 4834 S COTTAGE GROVE AVE | Owned by City | _ | C2-3 | 4 GRAND BOULEVARD | Unverified | _ |
| 17-35-104-022-0000 | 914 E OAKWOOD BLVD | Owned by City | _ | B3-3 | 4 OAKLAND | Unverified | |
| 20-03-425-030-0000 | 610 E 47TH ST | Owned by City | _ | B1-1 | 4 GRAND BOULEVARD | Unverified | |
| 20-03-426-020-0000 | 4600 S LANGLEY AVE | Owned by City | _ | RT-4 | 4 GRAND BOULEVARD | Unverified | |
| 20-03-426-021-0000 | 4604 S LANGLEY AVE | Owned by City | - | RT-4 | 4 GRAND BOULEVARD | Unverified | |
| 20-03-225-040-0000 | 4238 S LANGLEY AVE | Owned by City | | RT-4 | 4 GRAND BOULEVARD | Verified | 7/21/1999 - |
| 20-03-226-015-0000 | 4243 S LANGLEY AVE | | - | RT-4 | 4 GRAND BOULEVARD | Unverified | 7/21/1333 - |
| 20-03-220-013-0000 | 4515 S ELLIS AVE | Owned by City Owned by City | - | RT-4 | 4 KENWOOD | Verified | 5/12/1982 - |
| | 22 W VAN BUREN ST | | - | | 4 LOOP | | 3/12/1302 - |
| 17-16-235-007-0000 | | Owned by City | - | DX-16 | | Unverified | - |
| 17-16-247-064-0000 | 544 S STATE ST | Owned by City | - | PD 908 | 4 LOOP | Unverified | - |
| 17-34-121-077-0000 | 3401 S PRAIRIE AVE | Owned by City | - | RT-4 | 4 DOUGLAS | Unverified | - |
| 20-03-225-002-0000 | 4209 S CHAMPLAIN AVE | Owned by City | - | POS-2 | 4 GRAND BOULEVARD | Unverified | - |
| 20-03-225-005-0000 | 4215 S CHAMPLAIN AVE | Owned by City | - | RT-4 | 4 GRAND BOULEVARD | Unverified | - |
| 20-02-307-018-0000 | 4435 S ELLIS AVE | Owned by City | - | RT-4 | 4 KENWOOD | Unverified | - |
| 20-02-113-027-0000 | 4149 S DREXEL BLVD | Owned by City | - | RM-5 | 4 OAKLAND | Unverified | - |
| 20-03-223-020-0000 | 524 E 43RD ST 4116 S LAKE PARK AVE | Owned by City | - | RT-4 RM-5 | 4 GRAND BOULEVARD | Unverified Unverified | - |
| 20-02-117-024-0000 | | Owned by City | - | | 4 OAKLAND | | - |
| 17-35-101-009-0000 17-35-101-023-0000 | 751 E 37TH ST 3739 S ELLIS AVE | Owned by City Owned by City | - | RM-5 RM-5 | 4 OAKLAND 4 OAKLAND | Unverified Unverified | - |
| | | | - | | | | - |
| 20-10-218-006-0000 | 4917 S FORRESTVILLE AVE | Owned by City | - | RM-5 | 4 GRAND BOULEVARD | Unverified | - |
| 20-11-216-002-0000 | 4710 S LAKE PARK AVE | Owned by City | - | PD 62 | 4 KENWOOD | Unverified | - |
| 20-11-100-019-0000 20-10-217-047-0000 | 4755 S COTTAGE GROVE AVE 4958 S FORRESTVILLE AVE | Owned by City | - | RM-5 RM-5 | 4 KENWOOD 4 GRAND BOULEVARD | Unverified | - |
| | | Owned by City | - | | | Partially Verified | - |
| 20-10-203-005-0000 | 615 E 47TH ST | Owned by City | - | B1-1 | 4 GRAND BOULEVARD | Unverified | - |
| 20-03-217-018-0000 | 541 E BOWEN AVE | Owned by City | - | RT-4 | 4 GRAND BOULEVARD | Partially Verified | - |
| 20-03-217-029-0000 | 4125 S VINCENNES AVE | Owned by City | - | RT-4 | 4 GRAND BOULEVARD | Unverified | |
| 20-03-420-017-0000 | 4549 S EVANS AVE | Owned by City | - | RT-4 | 4 GRAND BOULEVARD | Partially Verified | - |
| 20-10-203-007-0000 17-35-104-013-0000 | 4715 S ST LAWRENCE AVE 3903 S LAKE PARK AVE | Owned by City | - | RM-5 | 4 GRAND BOULEVARD | Partially Verified | - |
| | | Owned by City | - | RM-5 | 4 OAKLAND | Partially Verified | - |
| 20-11-216-005-0000 | 4740 S LAKE PARK AVE | Owned by City | - | RM-5 | 4 KENWOOD 4 GRAND BOULEVARD | Partially Verified Partially Verified | - |
| 20-03-219-008-0000 | 4149 S LANGLEY AVE 4945 S ST LAWRENCE AVE | Owned by City | - | RT-4 | 4 GRAND BOULEVARD | Partially Verified | - |
| 20-10-218-013-0000 20-03-202-015-0000 | 3925 S LANGLEY AVE | Owned by City | - | RM-5 RM-5 | 4 GRAND BOULEVARD | Partially Verified | - |
| | | Owned by City | - | | 4 GRAND BOULEVARD | , | - |
| 20-10-211-013-0000 20-03-224-015-0000 | 4835 S ST LAWRENCE AVE 4231 S ST LAWRENCE AVE | Owned by City Owned by City | - | RM-5 RT-4 | 4 GRAND BOULEVARD | Partially Verified Partially Verified | |
| 20-10-218-019-0000 | 4908 S ST LAWRENCE AVE | Owned by City | - | RM-5 | 4 GRAND BOULEVARD | Partially Verified | |
| 20-10-218-019-0000 | 1010 E 42ND PL | Owned by City | - | RM-5 | 4 OAKLAND | Partially Verified | |
| 20-03-223-034-0000 | 4244 S ST LAWRENCE AVE | Owned by City | - | RT-4 | 4 GRAND BOULEVARD | Partially Verified | |
| 20-03-223-034-0000 | 938 E 41ST ST | Owned by City | | B3-3 | 4 OAKLAND | Partially Verified | |
| 20-02-105-001-0000 | 4001 S COTTAGE GROVE AVE | Owned by City | _ | C1-3 | 4 OAKLAND | Partially Verified | _ |
| 20-10-203-012-0000 | 4729 S ST LAWRENCE AVE | Owned by City | _ | RM-5 | 4 GRAND BOULEVARD | Partially Verified | _ |
| 20-03-224-027-0000 | 613 E 42ND ST | Owned by City | _ | RT-4 | 4 GRAND BOULEVARD | Unverified | - |
| 20-03-405-008-0000 | 4323 S LANGLEY AVE | Owned by City | _ | RT-4 | 4 GRAND BOULEVARD | Partially Verified | _ |
| 20-03-223-033-0000 | 4242 S ST LAWRENCE AVE | Owned by City | _ | RT-4 | 4 GRAND BOULEVARD | Partially Verified | _ |
| 20-10-210-035-0000 | 4858 S ST LAWRENCE AVE | Owned by City | _ | RM-5 | 4 GRAND BOULEVARD | Unverified | _ |
| 20-10-210-033-0000 | 4324 S LANGLEY AVE | Owned by City | _ | RT-4 | 4 GRAND BOULEVARD | Partially Verified | - |
| 20-03-419-054-0000 | 4550 S EVANS AVE | Owned by City | _ | RT-4 | 4 GRAND BOULEVARD | Partially Verified | |
| 20-02-401-021-0000 | 4401 S OAKENWALD AVE | Owned by City | _ | RM-5 | 4 KENWOOD | Partially Verified | |
| 20-10-203-015-0000 | 4739 S ST LAWRENCE AVE | Owned by City | _ | RM-5 | 4 GRAND BOULEVARD | Partially Verified | |
| 20-03-425-028-0000 | 606 E 47TH ST | Owned by City | _ | B1-1 | 4 GRAND BOULEVARD | Unverified | _ |
| 17-35-103-005-0000 | 861 E PERSHING RD | Owned by City | _ | RM-5 | 4 OAKLAND | Partially Verified | _ |
| 20-02-106-038-0000 | 4062 S ELLIS AVE | Owned by City | _ | B3-3 | 4 OAKLAND | Partially Verified | _ |
| 20-03-405-007-0000 | 4321 S LANGLEY AVE | Owned by City | _ | RT-4 | 4 GRAND BOULEVARD | Partially Verified | _ |
| 20-10-217-029-0000 | 4918 S FORRESTVILLE AVE | Owned by City | | RM-5 | 4 GRAND BOULEVARD | Partially Verified | _ |
| 20-02-303-026-0000 | 4300 S GREENWOOD AVE | Owned by City | - | B3-3 | 4 KENWOOD | Partially Verified | - |
| 20-03-227-031-0000 | 4232 S COTTAGE GROVE AVE | Owned by City | - | C1-3 | 4 GRAND BOULEVARD | Partially Verified | - |
| 20-03-427-001-0000 | 4601 S LANGLEY AVE | Owned by City | - | RT-4 | 4 GRAND BOULEVARD | Partially Verified | - |
| 20-03-211-028-0000 | 4008 S COTTAGE GROVE AVE | Owned by City | - | C1-3 | 4 GRAND BOULEVARD | Partially Verified | - |
| 20-03-425-013-0000 | 4604 S CHAMPLAIN AVE | Owned by City | - | RT-4 | 4 GRAND BOULEVARD | Partially Verified | - |
| 20-02-113-024-0000 | 4137 S DREXEL BLVD | Owned by City | - | RM-5 | 4 OAKLAND | Partially Verified | _ |
| 20-03-426-041-0000 | 4601 S CHAMPLAIN AVE | Owned by City | - | RT-4 | 4 GRAND BOULEVARD | Partially Verified | _ |
| 17-34-410-026-0000 | 3608 S LAKE PARK AVE | Owned by City | - | RM-5 | 4 OAKLAND | Partially Verified | - |
| 20-10-211-012-0000 | 4831 S ST LAWRENCE AVE | Owned by City | - | RM-5 | 4 GRAND BOULEVARD | Partially Verified | - |
| 20-03-219-007-0000 | 4147 S LANGLEY AVE | Owned by City | - | RT-4 | 4 GRAND BOULEVARD | Partially Verified | _ |
| 17-35-103-003-0000 | 859 E PERSHING RD | Owned by City | - | RM-5 | 4 OAKLAND | Partially Verified | _ |
| 17-35-101-087-0000 | 3852 S LAKE PARK AVE | Owned by City | - | RM-5 | 4 OAKLAND | Partially Verified | _ |
| 20-03-425-026-0000 | 4645 S ST LAWRENCE AVE | Owned by City | - | B1-1 | 4 GRAND BOULEVARD | Partially Verified | _ |
| 20-03-405-009-0000 | 4327 S LANGLEY AVE | Owned by City | - | RT-4 | 4 GRAND BOULEVARD | Partially Verified | - |
| 20-03-217-033-0000 | 4143 S VINCENNES AVE | Owned by City | - | RT-4 | 4 GRAND BOULEVARD | Unverified | - |
| | | | | | | | |
| | | | | | | | |

| 20-03-405-017-0000 | | | | | | |
|---------------------------------------------------------------------------------------------------------------------------------------------------------------------------------------------------------------------------------------------------------------------------------------------------------------------------------------------------------------------------------------------------------------------------------------------------------------------------------------------------------------------------------------------------------------------------------------------------------------------------------------------------------------------------------------------------------------------------------------------------------------------------------------------------------------------------------------------------------------------------------------------------------------------------------------------------------------------------------------------------------------------------------------------------------------------------------------------------------------------------------------------------------------------------------------------------------------------------------------------------------------------------------------------------------------------------------------|--------------------------------------------------------------------------------------------------------------------------------------------------------------------------------------------------------------------------------------------------------------------------------------------------------------------------------------------------------------------------------------------------------------------------------------------------------------------------------------------------------------------------------------------------------------------------------------------------------------------------------------------------------------------------------------------------------------------------------------------------------------------------------------------------------------------------------------------------------------------------------------------------------------------------------------------------------------------------------------------------------------------------------------------------------------------------------------------------------------------------------------------------------------------------------------------------------------------------------------------------------------------------------------------------------------------------------------------------------------------------------------------------------------------------------------------------------------------------------------------------------------------------------------------------------------------------------------------------------------------------------------------------------------------------------------------------------------------------------------------------------------------------------------------------------------------------------------------------------------------------------------------------------------------------------------------------------------------------------------------------------------------------------------------------------------------------------------------------------------------------------|---------------------------------------------------------------------------------------------------------------------------------------------------------------------------------------------------------------------------------------------------------------------------------------------------------------------------------------------------------------------------------------------------------------------------------------------------------------------------------------------------------------------------------------------------------------------------------------------------------------------------------------------------------------------------------------------------------------------------------------------------------------------------------------------------------------------------------------------------------------------------------------------------------------------------------------------------------------------------------------------------------------------------------------------------------------------------------------------------------------------------------------------------------------------------------------------------------------------------------------------------------------------------------------------------------------------------|--------------------------------------------------------------------------------------------------------------------------------------------------------------------------------------------------------------------------------------------------------------------------------------------------------------------------------------------------------------------------------------------------------------------------------------------------------------------------------------------------------------------------------------------------------------------------------------------------------------------------------------------------------------------------------------------------------------------------------------------------------------------------------------------------------------------------------------------------------------------------------------------------------------------------------------------------------------------------------------------------------------------------------------------------------------------------------------------------------------------------------------------------------------------------------------------------------------------------------------------------------------------------------------------------------------------------------------------------------------------------------------------------------------------------------------------------------------------------------------------------------------------------------------------------------------------------------------------------------------------------------------------------------------------------------------------------------------------------------------------------------------------------------------------------------------------------------------------------------------------------------------------------------------------------------------------------------------------------------------------------------------------------------------------------------------------------------------------------------------------------------|-------------------------------------------------------------------------------------------------------------------------------------------------------------------------------------------------------------------------------------------------------------------------------------------------------------------------------------------------------------------------------------------------------------------------------------------------------------------------------------------------------------------------------------------------------------------------------------------------------------------------------------------------------------------------------------------------------------------------------------------------------------------------------------------------------------------------------------------------------------------------------------------------------------------------------------------------------------------------------------------------------------------------------------------------------------------------------------------------------------------------------------------------------------------------------------------------------------------------------------------------------------------------------------------------------------------------------------------------------------------------------------------------------------------------------------------------------------------------------------------------------------------------------------------------------------------------------------------------------------------------------------------------------------------------------------------------------------------------------------------------------------------------------------------------------------------------------------------------------------------------------------------------------------------------------------------------------------------------------------------------------------------------------------------------------------------------------------------------------------------------------|--------------------------------------------------------------------------------------------------------------------------------------------------------------------------------------------------------------------------------------------------------------------------------------------------------------------------------------------------------------------------------------------------------------------------------------------------------------------------------------------------------------------------------------------------------------------------------------------------------------------------------------------------------------------------------------------------------------------------------------------------------------------------------------------------------------------------------------------------------------------------------------------------------------------------------------------------------------------------------------------------------------------------------------------------------------------------------------------------------------------------------------------------------------------------------------------------------------------------------------------------------------------------------------------------------------------------------------------------------------------------------------------------------------------------------------------------------------------------------------------------------------------------------------------------------------------------------------------------------------------------------------------------------------------------------------------------------------------------------------------------------------------------------------------------------------------------------------------------------------------------------------------------------------------------------------------------------------------------------------------------------------------------------------------------------------------------------------------------------------------------------|-------------------------------------------------------------------------------------------------------|
| | 4343 S LANGLEY AVE | Owned by City | - RT-4 | 4 GRAND BOULEVARD | Partially Verified - | - |
| 20-03-425-008-0000 | 4633 S ST LAWRENCE AVE | , , | - RM-5 | 4 GRAND BOULEVARD | Partially Verified - | - |
| 20-02-103-032-0000 | 3974 S LAKE PARK AVE | , , | - RM-5 | 4 OAKLAND | Partially Verified - | - |
| 20-03-223-038-0000 | 4256 S ST LAWRENCE AVE | | - RT-4 | 4 GRAND BOULEVARD | Partially Verified - | - |
| 20-02-107-040-0000 | 4080 S LAKE PARK AVE | Owned by City | - RM-5 - RT-4 | 4 OAKLAND | Partially Verified - | - |
| 20-03-215-021-0000 20-02-311-006-0000 | 741 E 41ST ST 4543 S COTTAGE GROVE AVE | Owned by City Owned by City | - R1-4 | 4 GRAND BOULEVARD 4 KENWOOD | Partially Verified - Partially Verified - | - |
| 20-03-217-032-0000 | 4141 S VINCENNES AVE | | - RT-4 | 4 GRAND BOULEVARD | Unverified - | - |
| 20-10-204-003-0000 | 647 E 47TH ST | Owned by City | - B1-1 | 4 GRAND BOULEVARD | Partially Verified - | = |
| 20-11-216-001-0000 | 4700 S LAKE PARK AVE | | - PD 62 | 4 KENWOOD | Partially Verified - | - |
| 20-03-217-031-0000 | 4139 S VINCENNES AVE | Owned by City | - RT-4 | 4 GRAND BOULEVARD | Unverified - | - |
| 20-10-231-001-0000 | 601 E 50TH PL | Owned by City | - RM-5 | 4 GRAND BOULEVARD | Partially Verified - | - |
| 20-03-219-006-0000 | 4145 S LANGLEY AVE | Owned by City | - RT-4 | 4 GRAND BOULEVARD | Partially Verified - | - |
| 20-10-204-031-0000 | 4720 S LANGLEY AVE | Owned by City | - RM-5 | 4 GRAND BOULEVARD | Unverified - | - |
| 20-03-215-020-0000 | 735 E 41ST ST | Owned by City Owned by City | - RT-4 - RT-4 | 4 GRAND BOULEVARD 4 GRAND BOULEVARD | Partially Verified - | - |
| 20-03-225-035-0000 20-02-119-013-0000 | 4222 S LANGLEY AVE 827 E 42ND PL | | - RM-5 | 4 OAKLAND | Partially Verified - Partially Verified - | - |
| 20-03-420-021-0000 | 714 E 46TH ST | Owned by City | - RT-4 | 4 GRAND BOULEVARD | Partially Verified - | _ |
| 20-03-420-010-0000 | 4531 S EVANS AVE | Owned by City | - RT-4 | 4 GRAND BOULEVARD | Partially Verified - | - |
| 20-03-405-015-0000 | 4339 S LANGLEY AVE | Owned by City | - RT-4 | 4 GRAND BOULEVARD | Partially Verified - | - |
| 20-02-103-005-0000 | 3938 S ELLIS AVE | Owned by City | - RM-5 | 4 OAKLAND | Partially Verified - | - |
| 17-34-410-030-0000 | 3612 S LAKE PARK AVE | Owned by City | - RM-5 | 4 OAKLAND | Unverified - | - |
| 20-02-304-043-0000 | 1130 E 44TH ST | Owned by City | - RM-5 | 4 KENWOOD | Partially Verified - | - |
| 20-10-210-025-0000 | 4822 S ST LAWRENCE AVE | , , | - RM-5 | 4 GRAND BOULEVARD | Partially Verified - | - |
| 20-10-217-030-0000 17-35-104-025-0000 | 4930 S FORRESTVILLE AVE 3821 S LAKE PARK AVE | Owned by City Owned by City | - RM-5 | 4 GRAND BOULEVARD 4 OAKLAND | Partially Verified - Unverified - | - |
| 20-03-219-003-0000 | 4139 S LANGLEY AVE | Owned by City | - RT-4 | 4 GRAND BOULEVARD | Partially Verified - | - |
| 20-03-224-034-0000 | 627 E 42ND ST | Owned by City | - RT-4 | 4 GRAND BOULEVARD | Unverified - | _ |
| 17-35-101-083-0000 | 3844 S LAKE PARK AVE | | - RM-5 | 4 OAKLAND | Partially Verified - | - |
| 20-03-215-022-0000 | 743 E 41ST ST | Owned by City | - RT-4 | 4 GRAND BOULEVARD | Partially Verified - | - |
| 20-03-223-001-0000 | 4235 S VINCENNES AVE | Owned by City | - RM-5 | 4 GRAND BOULEVARD | Partially Verified - | - |
| 20-03-425-029-0000 | 608 E 47TH ST | Owned by City | - B1-1 | 4 GRAND BOULEVARD | Partially Verified - | - |
| 20-02-116-009-0000 | 1008 E 42ND PL | Owned by City | - RM-5 | 4 OAKLAND | Partially Verified - | - |
| 20-03-224-013-0000 | 4225 S ST LAWRENCE AVE | Owned by City | - RT-4 | 4 GRAND BOULEVARD | Partially Verified - | - |
| 20-02-404-061-0000 | 4546 S OAKENWALD AVE | Owned by City | - RM-5 | 4 KENWOOD | Partially Verified - | - |
| 17-35-103-009-0000 | 3916 S LAKE PARK AVE | | - B3-3 | 4 OAKLAND | Partially Verified - | - |
| 20-02-311-003-0000 | 4525 S COTTAGE GROVE AVE | | - B1-5 | 4 KENWOOD | Partially Verified - | - |
| 20-03-425-010-0000 | 4637 S ST LAWRENCE AVE | Owned by City | - RM-5 | 4 GRAND BOULEVARD | Partially Verified - | - |
| 17-35-104-026-0000 | 3823 S LAKE PARK AVE | Owned by City | - RM-5 | 4 OAKLAND | Unverified - | - |
| 20-03-405-016-0000 | 4341 S LANGLEY AVE 4235 S ST LAWRENCE AVE | Owned by City | - RT-4 - RT-4 | 4 GRAND BOULEVARD | Partially Verified - | - |
| 20-03-224-017-0000 20-03-223-028-0000 | 4235 5 51 LAWRENCE AVE 544 E 43RD ST | | - RT-4 | 4 GRAND BOULEVARD 4 GRAND BOULEVARD | Unverified - Partially Verified - | - |
| 20-10-211-003-0000 | 4811 S ST LAWRENCE AVE | Owned by City | - RM-5 | 4 GRAND BOULEVARD | Partially Verified - | - |
| 20-03-428-027-0000 | 732 E 47TH ST | | - B1-1 | 4 GRAND BOULEVARD | Partially Verified - | _ |
| 20-10-206-011-0000 | 4733 S EVANS AVE | | - PD 109 | | Partially Verified - | _ |
| 20-02-106-028-0000 | 4018 S ELLIS AVE | Owned by City | - RM-5 | 4 OAKLAND | Partially Verified - | - |
| 20-10-210-031-0000 | 4840 S ST LAWRENCE AVE | Owned by City | - RM-5 | 4 GRAND BOULEVARD | Partially Verified - | - |
| 20-03-217-030-0000 | 4137 S VINCENNES AVE | Owned by City | - RT-4 | 4 GRAND BOULEVARD | Unverified - | - |
| 20-02-105-003-0000 | 4015 S COTTAGE GROVE AVE | Owned by City | - C1-3 | 4 OAKLAND | Partially Verified - | - |
| 20-03-224-026-0000 | 611 E 42ND ST | Owned by city | - RT-4 | 4 GRAND BOULEVARD | Unverified - | - |
| 20-03-420-015-0000 | 4543 S EVANS AVE | Owned by City | - RT-4 | 4 GRAND BOULEVARD | Partially Verified - | - |
| 20-03-420-032-0000 | 4544 S COTTAGE GROVE AVE | Owned by city | - B1-1 | 4 GRAND BOULEVARD | Partially Verified - | - |
| 20-02-404-107-0000 | 4435 S LAKE PARK AVE | | - RM-5 | 4 KENWOOD | Partially Verified - | - |
| 20-03-208-004-0000 25-15-321-043-0000 | 709 E OAKWOOD BLVD 1029 S WABASH AVE | Owned by City Owned by City | RM-5 DX-12 | 4 GRAND BOULEVARD 4 LOOP | Partially Verified - Unverified - | - |
| 23-13-321-043-0000 | 3766 S LAKE PARK AVE | | - RM-5 | 4 OAKLAND | Unverified - | - |
| 17-35-101-074-0000 | | | | T OAKLAND | | |
| 17-35-101-074-0000 17-35-103-013-0000 | | | | 4 OAKLAND | Partially Verified - | - |
| 17-35-101-074-0000 17-35-103-013-0000 20-03-419-037-0000 | 868 E OAKWOOD BLVD | Owned by City | - RM-5 | 4 OAKLAND 4 GRAND BOULEVARD | Partially Verified - Partially Verified - | - |
| 17-35-103-013-0000 | | | - RM-5 | | Partially Verified - Partially Verified - Partially Verified - | - |
| 17-35-103-013-0000 20-03-419-037-0000 | 868 E OAKWOOD BLVD 664 E 46TH ST | Owned by City Owned by City Owned by City | - RM-5 - RT-4 | 4 GRAND BOULEVARD | Partially Verified - | - - - |
| 17-35-103-013-0000 20-03-419-037-0000 20-03-201-062-0000 | 868 E OAKWOOD BLVD 664 E 46TH ST 3923 S VINCENNES AVE 709 E BOWEN AVE 2301 S DR MARTIN LUTHER KING JR DR | Owned by City Owned by City Owned by City Owned by City Owned by City | - RM-5 - RT-4 - RM-5 - RT-4 - PD 33: | 4 GRAND BOULEVARD 4 GRAND BOULEVARD 4 GRAND BOULEVARD 4 NEAR SOUTH SIDE | Partially Verified - Partially Verified - Partially Verified - Partially Verified | - - - - 3/25/1983 - |
| 17-35-103-013-0000 20-03-419-037-0000 20-03-201-062-0000 20-03-219-014-0000 17-27-201-006-0000 20-02-113-025-0000 | 868 E OAKWOOD BLVD 664 E 46TH ST 3923 S VINCENNES AVE 709 E BOWEN AVE 2301 S DR MARTIN LUTHER KING JR DR 4141 S DREXEL BLVD | Owned by City Owned by City Owned by City Owned by City Owned by City Owned by City | - RM-5 - RT-4 - RM-5 - RT-4 - PD 33: | 4 GRAND BOULEVARD 4 GRAND BOULEVARD 4 GRAND BOULEVARD 4 NEAR SOUTH SIDE 4 OAKLAND | Partially Verified - Partially Verified - Partially Verified - Partially Verified Partially Verified - | 3/25/1983 - - |
| 17-35-103-013-0000 20-03-419-037-0000 20-03-201-062-0000 20-03-219-014-0000 17-27-201-006-0000 20-02-113-025-0000 17-35-101-075-0000 | 868 E OAKWOOD BLVD 664 E 46TH ST 3923 S VINCENNES AVE 709 E BOWEN AVE 2301 S DR MARTIN LUTHER KING JR DR 4141 S DREXEL BLVD 3800 S LAKE PARK AVE | Owned by City Owned by City Owned by City Owned by City Owned by City Owned by City Owned by City | - RM-5 - RT-4 - RM-5 - RT-4 - PD 33: - RM-5 - RM-5 | 4 GRAND BOULEVARD 4 GRAND BOULEVARD 4 GRAND BOULEVARD 4 NEAR SOUTH SIDE 4 OAKLAND 4 OAKLAND | Partially Verified - Partially Verified - Partially Verified - Partially Verified Partially Verified - Unverified - | 3/25/1983 - - - |
| 17-35-103-013-0000 20-03-419-037-0000 20-03-201-062-0000 20-03-219-014-0000 17-27-201-006-0000 20-02-113-025-0000 17-35-101-075-0000 20-03-427-038-0000 | 868 E OAKWOOD BLVD 664 E 46TH ST 3923 S VINCENNES AVE 709 E BOWEN AVE 2301 S DR MARTIN LUTHER KING JR DR 4141 S DREXEL BLVD 3800 S LAKE PARK AVE 4644 S EVANS AVE | Owned by City Owned by City | - RM-5 - RT-4 - RM-5 - RT-4 - PD 33: - RM-5 - RM-5 - RM-5 - B3-3 | 4 GRAND BOULEVARD 4 GRAND BOULEVARD 4 GRAND BOULEVARD 4 NEAR SOUTH SIDE 4 OAKLAND 4 OAKLAND 4 GRAND BOULEVARD | Partially Verified - Unverified - Partially Verified - | 3/25/1983 - - 3 - - - |
| 17-35-103-013-0000 20-03-419-037-0000 20-03-201-062-0000 20-03-219-014-0000 17-27-201-006-0000 20-02-113-025-0000 17-35-101-075-0000 20-03-427-038-0000 20-03-427-038-0000 | 868 E OAKWOOD BLVD 664 E 46TH ST 3923 S VINCENNES AVE 709 E BOWEN AVE 2301 S DR MARTIN LUTHER KING JR DR 4141 S DREXEL BLVD 3800 S LAKE PARK AVE 4644 S EVANS AVE 706 E 42ND ST | Owned by City | - RM-5 - RT-4 - RM-5 - RT-4 - PD 33: - RM-5 - RM-5 - RM-5 - RM-5 - RM-7 - RM-7 | 4 GRAND BOULEVARD 4 GRAND BOULEVARD 4 GRAND BOULEVARD 4 NEAR SOUTH SIDE 4 OAKLAND 4 OAKLAND 4 GRAND BOULEVARD 4 GRAND BOULEVARD 4 GRAND BOULEVARD | Partially Verified - Unverified - Partially Verified - Unverified - | 3/25/1983 - - - - - |
| 17-35-103-013-0000 20-03-419-037-0000 20-03-210-062-0000 20-03-219-014-0000 17-27-201-006-0000 20-03-219-013-0000 20-03-427-038-0000 20-03-219-025-0000 17-34-410-008-0000 | 868 E OAKWOOD BLVD 664 E 46TH ST 3923 S VINCENNES AVE 709 E BOWEN AVE 2301 S DR MARTIN LUTHER KING JR DR 4141 S DREKEL BLVD 3800 S LAKE PARK AVE 4644 S EVANS AVE 706 E 42ND ST 3615 S ELIUS AVE | Owned by City Owned by City | - RM-5 - RT-4 - RM-5 - RT-4 - PD 33: - RM-5 | 4 GRAND BOULEVARD 4 GRAND BOULEVARD 4 GRAND BOULEVARD 5 HEAR SOUTH SIDE 5 OAKLAND 6 OAKLAND 6 GRAND BOULEVARD 6 GRAND BOULEVARD 7 OAKLAND 7 OAKLAND 7 OAKLAND | Partially Verified - Unverified - Partially Verified - Unverified - Partially Verified - Partially Verified - | 3/25/1983 - - - - - - - - |
| 17-35-103-013-0000 20-03-419-037-0000 20-03-210-062-0000 20-03-219-014-0000 17-27-201-006-0000 20-03-213-025-0000 17-35-101-075-0000 20-03-427-038-0000 20-03-219-025-0000 17-34-410-008-0000 20-03-404-041-0000 | 868 E OAKWOOD BLVD 664 E 46TH ST 3923 S VINCENNES AVE 709 E BOWEN AVE 2301 S DR MARTIN LUTHER KING JR DR 4141 S DREXEL BLVD 3800 S LAKE PARK AVE 4644 S EVANS AVE 706 E 42ND ST 615 S ELLIS AVE 638 E 44TH ST | Owned by City Owned by City | - RM-5 - RT-4 - RM-5 - RT-4 - PD 33: - RM-5 - RM-5 - RM-5 - B3-3 - RT-4 - RM-5 - RT-4 | 4 GRAND BOULEVARD 4 GRAND BOULEVARD 4 GRAND BOULEVARD 4 NEAR SOUTH SIDE 4 OAKLAND 4 OAKLAND 4 GRAND BOULEVARD | Partially Verified - Unverified - Partially Verified - Partially Verified - Partially Verified - Partially Verified - | 3/25/1983 - - - - - - - - - |
| 17-35-103-013-0000 20-03-419-037-0000 20-03-210-062-0000 20-03-219-014-0000 17-27-201-006-0000 20-03-219-013-0000 20-03-427-038-0000 20-03-219-025-0000 17-34-410-008-0000 | 868 E OAKWOOD BLVD 664 E 46TH ST 3923 S VINCENNES AVE 709 E BOWEN AVE 2301 S DR MARTIN LUTHER KING JR DR 4141 S DREKEL BLVD 3800 S LAKE PARK AVE 4644 S EVANS AVE 706 E 42ND ST 3615 S ELIUS AVE | Owned by City Owned by City | - RM-5 - RT-4 - RM-5 - RT-4 - PD 33: - RM-5 | 4 GRAND BOULEVARD 4 GRAND BOULEVARD 4 GRAND BOULEVARD 4 NEAR SOUTH SIDE 4 OAKLAND 4 OAKLAND 4 GRAND BOULEVARD 4 GRAND BOULEVARD 4 OAKLAND 4 GRAND BOULEVARD 4 GRAND BOULEVARD 4 OAKLAND 4 GRAND BOULEVARD 4 OAKLAND 4 OAKLAND | Partially Verified - Unverified - Partially Verified - Unverified - Partially Verified - Partially Verified - | 3/25/1983 - - - - - - - - |
| 17-35-103-013-0000 20-03-210-62-0000 20-03-219-014-0000 17-27-201-006-0000 20-03-219-014-0000 17-35-101-075-0000 20-03-219-025-0000 17-34-410-008-0000 20-03-219-025-0000 17-34-410-007-0000 | 868 E OAKWOOD BLVD 664 E 46TH ST 3923 S VINCENNES AVE 709 E BOWEN AVE 2301 S DR MARTIN LUTHER KING JR DR 4141 S DREXEL BLVD 3800 S LAKE PARK AVE 4644 S EVANS AVE 706 E 42ND ST 3615 S ELLIS AVE 638 E 44TH ST 3613 S ELLIS AVE | Owned by City Owned by City | - RM-5 - RT-4 - RM-5 - RT-4 - PD 33 - RM-5 - RM-5 - RM-5 - RM-5 - RT-4 - RM-5 - RM-5 | 4 GRAND BOULEVARD 4 GRAND BOULEVARD 4 GRAND BOULEVARD 4 NEAR SOUTH SIDE 4 OAKLAND 4 OAKLAND 4 GRAND BOULEVARD 4 GRAND BOULEVARD 4 OAKLAND 4 GRAND BOULEVARD 4 GRAND BOULEVARD 4 OAKLAND 4 GRAND BOULEVARD 4 OAKLAND 4 OAKLAND | Partially Verified - Unverified - Partially Verified - | 3/25/1983 - - - - - - - - - - |
| 17-35-103-013-0000 20-03-419-037-0000 20-03-219-016-62-0000 20-03-219-014-0000 17-27-201-006-0000 20-03-103-0000 20-03-427-038-0000 20-03-427-038-0000 17-34-410-008-0000 20-03-404-041-0000 17-34-410-007-0000 17-34-410-007-0000 | 868 E OAKWOOD BLVD 664 E 46TH ST 3923 S VINCENNES AVE 709 E BOWEN AVE 2301 S DR MARTIN LUTHER KING JR DR 4141 S DREKEB BLVD 3800 S LAKE PARK AVE 4644 S EVANS AVE 706 E 42ND ST 3615 S ELLIS AVE 638 E 44TH ST 6313 S ELLIS AVE 2930 S ELLIS AVE | Owned by City | - RM-5 - RT-4 - RM-5 - RT-4 - PD 33 - RM-5 - RM-5 - RM-5 - RM-5 - RM-5 - RT-4 - RM-5 - RT-4 - RM-5 - PD 11: | 4 GRAND BOULEVARD 4 GRAND BOULEVARD 4 GRAND BOULEVARD 7 GRAND BOULEVARD 7 NEAR SOUTH SIDE 7 OAKLAND 7 OAKLAND 7 GRAND BOULEVARD 7 OAKLAND 7 GRAND BOULEVARD 7 GRAND BOULEVARD 7 OAKLAND 7 GRAND BOULEVARD 7 OAKLAND 7 OAKLAND | Partially Verified - Unverified - Partially Verified - Unverified - Partially Verified - Partially Verified - Partially Verified - Partially Verified - Unverified - Unverified - Unverified - | 3/25/1983 - - - - - - - - - - - - - |
| 17-35-103-013-0000 20-03-419-037-0000 20-03-219-016-62-0000 20-03-219-014-0000 17-27-201-006-0000 20-02-113-025-0000 17-35-101-075-0000 20-03-427-038-0000 20-03-427-038-0000 20-03-404-041-0000 17-34-410-008-0000 20-03-404-041-0000 17-27-409-067-0000 20-10-214-032-00000 20-10-211-0033-00000 | 868 E OAKWOOD BLVD 664 E 46TH ST 3923 S VINCENNES AVE 709 E BOWEN AVE 2301 S DR MARTIN LUTHER KING JR DR 4141 S DREKEB LIVD 3800 S LAKE PARK AVE 4644 S EVANS AVE 706 E 42ND ST 3615 S ELLIS AVE 638 E 44TH ST 3613 S ELLIS AVE 2930 S ELLIS AVE 4823 S EVANS AVE 4823 S EVANS AVE 4825 S VINCENNES AVE 4850 S ST LAWRENCE AVE | Owned by City | - RM-5 RT-4 PD 33: RM-5 RM-5 RM-5 RM-5 RM-5 RM-5 RM-5 RM-5 | 4 GRAND BOULEVARD 4 GRAND BOULEVARD 4 GRAND BOULEVARD 7 GRAND BOULEVARD 7 OAKLAND 7 OAKLAND 7 GRAND BOULEVARD 7 GRAND BOULEVARD 7 GRAND BOULEVARD 7 GRAND BOULEVARD 7 OAKLAND 7 GRAND BOULEVARD 7 OAKLAND 7 GRAND BOULEVARD 8 GRAND BOULEVARD 9 GRAND BOULEVARD 9 GRAND BOULEVARD 9 GRAND BOULEVARD 10 GRAND BOULEVARD 11 GRAND BOULEVARD 12 GRAND BOULEVARD 13 GRAND BOULEVARD 14 GRAND BOULEVARD 15 GRAND BOULEVARD | Partially Verified - Unverified - Partially Verified - Unverified - Unverified - | 3/25/1983 - - - 3/25/1983 - - - - - - - - |
| 17-35-103-013-0000 20-03-419-037-0000 20-03-210-062-0000 20-03-219-014-0000 17-27-201-006-0000 20-03-113-025-0000 17-35-101-075-0000 20-03-427-038-0000 20-03-427-038-0000 20-03-404-041-0000 17-34-410-008-0000 20-03-404-041-0000 17-34-410-007-0000 20-10-214-032-0000 20-03-217-004-0000 20-10-211-003-0000 20-10-211-0015-0000 | 868 E OAKWOOD BLVD 664 E 46TH ST 3923 S VINCENNES AVE 709 E BOWEN AVE 2301 S DR MARTIN LUTHER KING JR DR 4141 S DREXEL BLVD 3800 S LAKE PARK AVE 4644 S EVANS AVE 706 E 42ND ST 3615 S ELLIS AVE 638 E 44TH ST 3613 S ELLIS AVE 4823 S EVANS AVE 4823 S S VINCENNES AVE 4850 S ST LAWRENCE AVE 4851 S ST LAWRENCE AVE | Owned by City | - RM-5 - RT-4 - PD 33: - RM-5 - PD 11: - RM-5 - POS-2 - RM-5 - RM-5 - PM-5 - RM-5 | 4 GRAND BOULEVARD 4 GRAND BOULEVARD 4 GRAND BOULEVARD 4 NEAR SOUTH SIDE 4 OAKLAND 4 OAKLAND 4 GRAND BOULEVARD 4 GRAND BOULEVARD 4 GRAND BOULEVARD 4 OAKLAND 4 GRAND BOULEVARD 4 OAKLAND 3 DOULEVARD 4 OAKLAND 6 GRAND BOULEVARD 4 GRAND BOULEVARD | Partially Verified - Unverified - Partially Verified - | 3/25/1983 - - - - - - - - - - - - - - - |
| 17-35-103-013-0000 20-03-210-62-0000 20-03-219-014-0000 20-03-219-014-0000 17-27-201-006-0000 20-03-219-013-0000 20-03-219-03-0000 20-03-219-025-0000 17-34-410-008-0000 20-03-219-025-0000 17-34-410-007-0000 17-27-409-067-0000 20-10-214-032-0000 20-10-214-032-0000 20-10-213-006-0000 20-10-213-006-0000 | 868 E OAKWOOD BLVD 664 E 46TH ST 3923 S VINCENNES AVE 709 E BOWEN AVE 2301 S DR MARTIN LUTHER KING JR DR 4141 S DREXEL BLVD 3800 S LAKE PARK AVE 4644 S EVANS AVE 706 E 42ND ST 3615 S ELLIS AVE 638 E 44TH ST 3613 S ELLIS AVE 2930 S ELLIS AVE 4823 S EVANS AVE 4850 S ST LAWRENCE AVE 4850 S ST LAWRENCE AVE 4811 S LANGLEY AVE 4720 S EVANS AVE | Owned by City | RM-5 RT-4 RM-5 RT-4 PD 33 RM-5 RT-4 RM-5 RT-4 RM-5 RT-4 RM-5 RT-4 RM-5 PD 11: RM-5 RM-5 RM-5 RM-5 RM-5 RM-5 RM-5 RM-5 | 4 GRAND BOULEVARD 4 GRAND BOULEVARD 4 GRAND BOULEVARD 4 NEAR SOUTH SIDE 4 OAKLAND 4 OAKLAND 4 GRAND BOULEVARD 4 GRAND BOULEVARD 4 OAKLAND 6 GRAND BOULEVARD 7 OAKLAND 8 OAKLAND 9 OAKLAND | Partially Verified - Unverified - Partially Verified - | 3/25/1983 - - - - - - - - - - - - - - - - - - - |
| 17-35-103-013-0000 20-03-419-037-0000 20-03-219-016-62-0000 20-03-219-014-0000 17-27-201-006-0000 20-02-113-025-0000 17-35-101-075-0000 20-03-219-025-0000 17-34-410-008-0000 20-03-404-041-0000 17-34-410-007-0000 17-27-409-067-0000 20-10-214-032-0000 20-10-214-032-0000 20-10-213-006-0000 20-10-213-006-0000 20-10-213-006-0000 20-10-213-005-0000 17-34-321-004-0000 | 868 E OAKWOOD BLVD 664 E 46TH ST 3923 S VINCENNES AVE 709 E BOWEN AVE 2301 S DR MARTIN LUTHER KING JR DR 4141 S DREKER BLVD 3800 S LAKE PARK AVE 4644 S EVANS AVE 706 E 42ND ST 3615 S ELLIS AVE 638 E 44TH ST 3613 S ELLIS AVE 2930 S ELLIS AVE 4823 S EVANS AVE 4823 S EVANS AVE 4825 S T LAWRENCE AVE 4811 S LANGLEY AVE 4811 S LANGLEY AVE 4720 S EVANS AVE 309 S STATE ST | Owned by City | - RM-5 - RT-4 - PD 33 - RM-5 - PD 11: - RM-5 - POS-2 - RM-5 | 4 GRAND BOULEVARD 4 GRAND BOULEVARD 4 GRAND BOULEVARD 7 GRAND BOULEVARD 7 OAKLAND 7 OAKLAND 7 GRAND BOULEVARD 7 GRAND BOULEVARD 7 GRAND BOULEVARD 7 OAKLAND 7 GRAND BOULEVARD 7 OAKLAND 7 GRAND BOULEVARD 7 OAKLAND 7 GRAND BOULEVARD | Partially Verified - Unverified - Partially Verified - | 3/25/1983 - |
| 17-35-103-013-0000 20-03-219-013-0000 20-03-219-014-0000 20-03-219-014-0000 17-27-201-006-0000 20-03-219-013-025-0000 17-35-101-075-0000 20-03-219-025-0000 17-34-410-008-0000 20-03-219-025-0000 17-34-410-007-0000 17-34-410-007-0000 20-10-213-005-0000 20-10-213-005-0000 20-10-213-005-0000 20-10-213-006-0000 20-10-213-006-0000 20-10-213-006-0000 20-10-235-021-0000 17-34-321-004-0000 20-02-30-30-27-0000 | 868 E OAKWOOD BLVD 664 E 46TH ST 3923 S VINCENNES AVE 709 E BOWEN AVE 2301 S DR MARTIN LUTHER KING JR DR 4141 S DREXEL BLVD 3800 S LAKE PARK AVE 4644 S EVANS AVE 706 E 42ND ST 3615 S ELLIS AVE 638 E 44TH ST 3613 S ELLIS AVE 2930 S ELLIS AVE 4823 S EVANS AVE 4153 S VINCENNES AVE 4850 S ST LAWRENCE AVE 4811 S LANGLEY AVE 4720 S EVANS AVE 4720 S EVANS AVE 4730 S EVANS AVE 4730 S EVANS AVE 4730 S EVANS AVE 4730 S EVANS AVE | Owned by City | - RM-5 - RT-4 - RM-5 - RT-5 - RM-5 - RM-5 - RM-5 - RM-5 - RM-5 - RT-4 - RM-5 - RT-4 - RM-5 - RT-5 - RM-5 - | 4 GRAND BOULEVARD 4 GRAND BOULEVARD 4 GRAND BOULEVARD 5 AND BOULEVARD 4 NEAR SOUTH SIDE 4 OAKLAND 4 GRAND BOULEVARD 4 GRAND BOULEVARD 4 GRAND BOULEVARD 4 GRAND BOULEVARD 4 OAKLAND 3 DOUGLAS 4 GRAND BOULEVARD 5 GRAND BOULEVARD 5 GRAND BOULEVARD 6 GRAND BOULEVARD 7 GRAND BOULEVARD | Partially Verified - | 3/25/1983 - 3/25/1983 - - - - - - - - - - - - - - |
| 17-35-103-013-0000 20-03-210-062-0000 20-03-219-014-0000 20-03-219-014-0000 17-27-201-006-0000 20-03-219-013-0000 20-03-219-03-0000 20-03-219-025-0000 17-34-410-008-0000 20-03-219-025-0000 17-34-410-007-0000 17-27-409-067-0000 20-10-214-032-0000 20-10-210-033-0000 20-10-215-004-0000 20-10-213-006-0000 20-10-213-006-0000 20-10-233-0027-0000 17-34-410-007-0000 17-34-321-004-0000 20-03-230-027-0000 17-34-410-017-0000 | 868 E OAKWOOD BLVD 664 E 46TH ST 3923 S VINCENNES AVE 709 E BOWEN AVE 2301 S DR MARTIN LUTHER KING JR DR 4141 S DREXEL BLVD 3800 S LAKE PARK AVE 4644 S EVANS AVE 706 E 42ND ST 3615 S ELLIS AVE 638 E 44TH ST 6313 S ELLIS AVE 2930 S ELLIS AVE 4823 S EVANS AVE 4153 S VINCENNES AVE 4850 S ST LAWRENCE AVE 4811 S LANGLEY AVE 4720 S EVANS AVE 309 S STATE ST 3044 S GREENWOOD AVE 3637 S ELLIS AVE | Owned by City | - RM-5 RT-4 PD33: RM-5 RM-5 RM-5 RT-4 RM-5 RT-4 RM-5 RT-4 RM-5 RT-4 RM-5 PD 11: RM-5 PD5-2 RM-5 RM-5 RM-5 RM-5 RM-5 RM-5 RM-5 RM-5 | 4 GRAND BOULEVARD 4 GRAND BOULEVARD 4 GRAND BOULEVARD 4 NEAR SOUTH SIDE 4 OAKLAND 4 OAKLAND 4 GRAND BOULEVARD 4 GRAND BOULEVARD 4 GRAND BOULEVARD 4 OAKLAND 3 OAKLAND 4 GRAND BOULEVARD 5 OAKLAND 5 OAKLAND 6 GRAND BOULEVARD 6 GRAND BOULEVARD 7 GRAND BOULEVARD 8 GRAND BOULEVARD 9 GRAND BOULEVARD 9 GRAND BOULEVARD 9 GRAND BOULEVARD 9 GRAND BOULEVARD 1 GRAND BOULEVARD 2 GRAND BOULEVARD 2 GRAND BOULEVARD 3 GRAND BOULEVARD 4 GRAND BOULEVARD | Partially Verified - Unverified - Partially Verified - | 3/25/1983 - - - - - - - - - - - - - - - - - - - |
| 17-35-103-013-0000 20-03-419-037-0000 20-03-219-016-62-0000 20-03-219-014-0000 17-27-201-005-0000 20-02-13-025-0000 17-35-101-075-0000 20-03-219-025-0000 17-34-410-008-0000 20-03-404-041-0000 17-34-410-007-0000 20-10-214-032-0000 20-10-214-032-0000 20-10-213-005-0000 20-10-213-005-0000 20-10-213-005-0000 20-10-233-027-0000 17-34-321-004-0000 20-02-303-027-0000 17-34-3410-17-0000 20-03-303-007-00000 20-10-23-007-00000 20-10-23-007-00000 20-10-23-007-00000 20-10-23-007-00000 20-10-23-007-00000 20-10-23-007-00000 | 868 E OAKWOOD BLVD 664 E 46TH ST 3923 S VINCENNES AVE 709 E BOWEN AVE 2301 S DR MARTIN LUTHER KING JR DR 4141 S DREKEB BLVD 3800 S LAKE PARK AVE 4644 S EVANS AVE 706 E 42ND ST 3615 S ELLIS AVE 638 E 44TH ST 3613 S ELLIS AVE 2930 S ELLIS AVE 4823 S EVANS AVE 4823 S EVANS AVE 4825 S T LAWRENCE AVE 4811 S LANGLEY AVE 4811 S LANGLEY AVE 4720 S EVANS AVE 309 S STATE ST 4304 S GREENWOOD AVE 3637 S ELLIS AVE 4314 S EVANS AVE | Owned by City | - RM-5 RT-4 PD 33: RM-5 RM-5 RM-5 RM-5 RM-5 RM-5 RM-5 RM-5 | 4 GRAND BOULEVARD 4 GRAND BOULEVARD 4 GRAND BOULEVARD 4 GRAND BOULEVARD 7 OAKLAND 6 OAKLAND 6 GRAND BOULEVARD 7 OAKLAND 7 OAKLAND 7 OAKLAND 7 OAKLAND 7 OAKLAND 7 OAKLAND 8 OOULEVARD 8 OOULEVARD 9 OAKLAND 9 OOULEVARD 9 OAKLAND 9 OOULEVARD 9 OOULEVARD 9 ORAND BOULEVARD | Partially Verified - | 3/25/1983 - |
| 17-35-103-013-0000 20-03-219-01-062-0000 20-03-219-014-0000 17-27-201-006-0000 20-03-219-014-0000 17-35-101-075-0000 20-03-219-038-0000 20-03-219-025-0000 17-34-410-008-0000 20-03-219-025-0000 17-34-410-007-0000 17-34-410-007-0000 17-27-099-067-0000 20-10-219-035-0000 20-10-219-0000 20-10-219-0000 20-10-219-0000 20-10-219-0000 20-10-219-0000 20-10-219-0000 20-10-219-0000 17-34-410-017-0000 17-34-410-017-0000 17-34-410-017-0000 17-34-410-017-0000 | 868 E OAKWOOD BLVD 664 E 46TH ST 3923 S VINCENNES AVE 709 E BOWEN AVE 2301 S DR MARTIN LUTHER KING JR DR 4141 S DREXEL BLVD 3800 S LAKE PARK AVE 4644 S EVANS AVE 706 E 42ND ST 3615 S ELLIS AVE 638 E 44TH ST 3613 S ELLIS AVE 2930 S ELLIS AVE 4823 S EVANS AVE 4153 S VINCENNES AVE 4850 S ST LAWRENCE AVE 4850 S ST LAWRENCE AVE 4811 S LANGLEY AVE 4720 S EVANS AVE 4720 S EVANS AVE 309 S STATE ST 4304 S GREENWOOD AVE 3637 S ELLIS AVE 4314 S EVANS AVE | Owned by City | - RM-5 - RT-4 - RM-5 - RT-5 - RM-5 - RM-5 - RM-5 - RM-5 - RT-4 - RM-5 - RT-4 - RM-5 - RT-4 - RM-5 - P0 1:1 - RM-5 - P0 1:1 - RM-5 - RM- | 4 GRAND BOULEVARD 4 GRAND BOULEVARD 4 GRAND BOULEVARD 4 NEAR SOUTH SIDE 4 OAKLAND 4 OAKLAND 4 GRAND BOULEVARD 4 GRAND BOULEVARD 4 GRAND BOULEVARD 4 OAKLAND 6 GRAND BOULEVARD 4 OAKLAND 6 GRAND BOULEVARD 4 OAKLAND 6 GRAND BOULEVARD 4 OAKLAND 4 GRAND BOULEVARD 4 OAKLAND | Partially Verified - | 3/25/1983 - 3/25/1983 |
| 17-35-103-013-0000 20-03-419-037-0000 20-03-219-016-62-0000 20-03-219-014-0000 17-27-201-005-0000 20-02-13-025-0000 17-35-101-075-0000 20-03-219-025-0000 17-34-410-008-0000 20-03-404-041-0000 17-34-410-007-0000 20-10-214-032-0000 20-10-214-032-0000 20-10-213-005-0000 20-10-213-005-0000 20-10-213-005-0000 20-10-233-027-0000 17-34-321-004-0000 20-02-303-027-0000 17-34-3410-17-0000 20-02-303-027-0000 17-34-410-17-0000 20-03-405-020-0000 | 868 E OAKWOOD BLVD 664 E 46TH ST 3923 S VINCENNES AVE 709 E BOWEN AVE 2301 S DR MARTIN LUTHER KING JR DR 4141 S DREKEB BLVD 3800 S LAKE PARK AVE 4644 S EVANS AVE 706 E 42ND ST 3615 S ELLIS AVE 638 E 44TH ST 3613 S ELLIS AVE 2930 S ELLIS AVE 4823 S EVANS AVE 4823 S EVANS AVE 4825 S T LAWRENCE AVE 4811 S LANGLEY AVE 4811 S LANGLEY AVE 4720 S EVANS AVE 309 S STATE ST 4304 S GREENWOOD AVE 3637 S ELLIS AVE 4314 S EVANS AVE | Owned by City | - RM-5 RT-4 PD 33: RM-5 RM-5 RM-5 RM-5 RM-5 RM-5 RM-5 RM-5 | 4 GRAND BOULEVARD 4 GRAND BOULEVARD 4 GRAND BOULEVARD 4 GRAND BOULEVARD 7 OAKLAND 6 OAKLAND 6 GRAND BOULEVARD 7 OAKLAND 7 OAKLAND 7 OAKLAND 7 OAKLAND 7 OAKLAND 7 OAKLAND 8 OOULEVARD 8 OOULEVARD 9 OAKLAND 9 OOULEVARD 9 OAKLAND 9 OOULEVARD 9 OOULEVARD 9 ORAND BOULEVARD | Partially Verified - | 3/25/1983 - |
| 17-35-103-013-0000 20-03-219-016-20000 20-03-219-014-0000 17-27-201-006-0000 20-03-219-014-0000 17-35-101-075-0000 20-03-219-035-0000 20-03-219-025-0000 17-34-410-008-0000 20-03-219-025-0000 17-34-410-007-0000 17-27-409-067-0000 20-10-214-032-0000 20-10-210-033-0000 20-10-215-004-0000 20-10-219-003-20000 20-10-213-006-0000 20-10-213-006-0000 20-10-23-006-0000 20-10-34-34-10-0000 20-03-317-004-0000 20-03-317-004-0000 20-10-31-004-0000 20-10-31-004-0000 20-10-31-004-0000 20-10-31-004-0000 20-10-31-004-0000 20-10-31-004-0000 20-10-31-004-0000 20-10-31-004-0000 20-10-31-004-0000 20-10-31-004-0000 20-10-31-004-0000 20-10-31-004-0000 20-10-31-004-0000 20-10-31-004-0000 20-10-31-004-0000 | 868 E OAKWOOD BLVD 664 E 46TH ST 3923 S VINCENNES AVE 709 E BOWEN AVE 2301 S DR MARTIN LUTHER KING JR DR 4141 S DREXEL BLVD 3800 S LAKE PARK AVE 4644 S EVANS AVE 706 E 42ND ST 3615 S ELLIS AVE 638 E 44TH ST 3613 S ELLIS AVE 2930 S ELLIS AVE 4823 S EVANS AVE 4153 S VINCENNES AVE 4850 S ST LAWRENCE AVE 4850 S ST LAWRENCE AVE 4811 S LANGLEY AVE 4720 S EVANS AVE 309 S STATE ST 3044 S GREENWOOD AVE 3637 S ELLIS AVE 4314 S EVANS AVE 4314 S EVANS AVE 4314 S EVANS AVE 536 S TS ELLIS AVE | Owned by City | - RM-5 - RT-4 - PD 33 - RM-5 - PD 11: - RM-5 - POS-2 - RM-5 | 4 GRAND BOULEVARD 4 GRAND BOULEVARD 4 GRAND BOULEVARD 4 GRAND BOULEVARD 7 AND BOULEVARD 4 OAKLAND 4 OAKLAND 6 GRAND BOULEVARD 7 AND BOULEVARD 7 AND BOULEVARD 8 AND BOULEVARD 9 GRAND BOULEVARD 9 AND | Partially Verified - Unverified - Partially Verified - | 3/25/1983 |
| 17-35-103-013-0000 20-03-419-037-0000 20-03-219-016-62-0000 20-03-219-014-0000 17-27-201-006-00000 20-02-13-025-0000 17-35-101-075-0000 20-03-219-025-0000 17-34-410-008-0000 20-03-404-041-0000 17-34-410-007-0000 20-10-214-032-0000 20-10-214-032-0000 20-10-213-006-0000 20-10-213-006-0000 20-10-233-021-0000 17-34-321-004-0000 20-10-23-007-0000 17-34-34-10-017-0000 20-03-217-0000 17-34-410-038-0000 20-02-103-038-0000 17-35-101-007-0000 | 868 E OAKWOOD BLVD 664 E 46TH ST 3923 S VINCENNES AVE 709 E BOWEN AVE 2301 S DR MARTIN LUTHER KING JR DR 4141 S DREKEB LIVD 3800 S LAKE PARK AVE 4644 S EVANS AVE 706 E 42ND ST 3615 S ELLIS AVE 638 E 44TH ST 3613 S ELLIS AVE 2930 S ELLIS AVE 4823 S EVANS AVE 4823 S EVANS AVE 4823 S EVANS AVE 4825 S T LAWRENCE AVE 4811 S LANGLEY AVE 4720 S EVANS AVE 309 S STATE ST 4304 S GREENWOOD AVE 3637 S ELLIS AVE 4314 S EVANS AVE 4314 S EVANS AVE 538 E 37TH ST 3982 S ELLIS AVE 3713 S ELLIS AVE | Owned by City | - RM-5 - RT-4 - PD 33 - RM-5 - RM-5 - RM-5 - RM-5 - RM-5 - RT-4 - RM-5 - PD 11: - RM-5 - POS-2 - RM-5 | 4 GRAND BOULEVARD 4 GRAND BOULEVARD 4 GRAND BOULEVARD 4 GRAND BOULEVARD 7 OAKLAND 4 OAKLAND 4 GRAND BOULEVARD 4 OAKLAND 6 GRAND BOULEVARD 7 OAKLAND 7 OAKLAND 7 OAKLAND 7 OAKLAND 8 GRAND BOULEVARD 9 OAKLAND 9 OAKLAND 9 OAKLAND 10 OAKLAND 10 OAKLAND 10 OAKLAND 10 OAKLAND 11 OAKLAND 12 OAKLAND 13 OAKLAND 14 GRAND BOULEVARD 15 OAKLAND 16 OAKLAND 17 OAKLAND 18 OAKLAND | Partially Verified - Verified | 3/25/1983 - |
| 17-35-103-013-0000 20-03-419-037-0000 20-03-219-014-0000 17-27-201-005-0000 20-03-219-014-0000 17-35-101-075-0000 20-03-219-025-0000 17-35-101-075-0000 20-03-219-025-0000 17-34-410-008-0000 20-03-404-041-0000 17-34-410-007-0000 20-10-214-032-0000 20-10-214-032-0000 20-10-213-005-0000 20-10-213-005-0000 17-34-321-004-0000 20-10-235-021-0000 17-34-410-038-0000 20-02-03-1038-0000 17-35-101-007-0000 17-35-101-007-0000 20-10-213-005-0000 17-35-101-007-0000 20-10-213-017-0000 20-10-213-017-0000 20-10-213-017-0000 20-10-213-017-0000 20-10-213-017-0000 20-10-213-017-0000 20-10-213-017-0000 20-10-213-017-0000 20-10-213-017-0000 20-10-213-017-0000 | 868 E OAKWOOD BLVD 664 E 4GTH ST 3923 S VINCENNES AVE 709 E BOWEN AVE 2301 S DR MARTIN LUTHER KING JR DR 4141 S DREKEB BLVD 3800 S LAKE PARK AVE 4644 S EVANS AVE 706 E 42ND ST 3615 S ELLIS AVE 638 E 44TH ST 3613 S ELLIS AVE 2930 S ELLIS AVE 4823 S EVANS AVE 4823 S EVANS AVE 4850 S ST LAWRENCE AVE 4811 S LANGLEY AVE 4870 S EVANS AVE 309 S STATE ST 4304 S GREENWOOD AVE 3637 S ELLIS AVE 4314 S EVANS AVE 4314 S EVANS AVE 4315 S S TLAST ST 4304 S GREENWOOD AVE 3637 S ELLIS AVE 4314 S EVANS AVE 4315 S S TH ST 3982 S ELLIS AVE 4817 S LANGLEY AVE 4817 S LANGLEY AVE 4518 S TH ST 3982 S ELLIS AVE 4817 S LANGLEY AVE 4817 S LANGLEY AVE 4817 S LANGLEY AVE 4518 S TH ST 3982 S ELLIS AVE 4817 S LANGLEY AVE | Owned by City | - RM-5 - RT-4 - PD 33 - RM-5 - RM-5 - RM-5 - RM-5 - RM-5 - RT-4 - RM-5 - PD 11: - RM-5 - POS-2 - RM-5 - RM- | 4 GRAND BOULEVARD 4 GRAND BOULEVARD 4 GRAND BOULEVARD 4 GRAND BOULEVARD 7 OAKLAND 6 OAKLAND 6 GRAND BOULEVARD 7 OAKLAND 7 OAKLAND 7 OAKLAND 7 OAKLAND 8 OAKLAND 8 OAKLAND 8 OAKLAND 8 OAKLAND 9 OAKLAND | Partially Verified - Partially | 3/25/1983 - 3/25/1983 |
| 17-35-103-013-0000 20-03-219-01-062-0000 20-03-219-014-0000 17-27-201-006-0000 20-03-219-014-0000 17-35-101-075-0000 20-03-219-025-0000 17-35-101-075-0000 20-03-219-025-0000 17-34-410-008-0000 20-03-219-025-0000 17-34-410-007-0000 17-27-409-067-0000 20-10-210-033-0000 20-10-210-033-0000 20-10-210-033-0000 20-10-210-033-0000 20-10-210-033-0000 20-10-210-033-0000 20-10-210-033-0000 20-10-210-033-0000 20-10-210-033-0000 20-10-213-035-0000 17-34-410-017-0000 20-03-101-035-0000 20-03-101-037-0000 20-03-101-007-0000 20-03-101-007-0000 20-03-404-0022-0000 20-03-211-009-0000 20-03-211-009-0000 20-03-211-009-0000 20-03-211-009-0000 20-03-211-009-0000 | 868 E OAKWOOD BLVD 664 E 46TH ST 3923 S VINCENNES AVE 709 E BOWEN AVE 2301 S DR MARTIN LUTHER KING JR DR 4141 S DREXEL BLVD 3800 S LAKE PARK AVE 4644 S EVANS AVE 706 E 42ND ST 3615 S ELLIS AVE 638 E 44TH ST 3613 S ELLIS AVE 2930 S ELLIS AVE 4823 S EVANS AVE 4153 S VINCENNES AVE 4850 S ST LAWRENCE AVE 4811 S LANGLEY AVE 4720 S EVANS AVE 303 S STATE ST 3043 C SELLIS AVE 4314 S EVANS AVE 5637 S ELLIS AVE 4314 S EVANS AVE 4314 S EVANS AVE 4314 S EVANS AVE 4315 S ELLIS AVE 4314 S EVANS AVE 4314 S EVANS AVE 5637 S ELLIS AVE 4315 S LANGLEY AVE 4317 S LANGLEY AVE 4517 S LAKE PARK AVE 705 E 40TH ST 505 E 40TH ST | Owned by City | - RM-5 - RT-4 - PD 33 - RM-5 - RM-5 - RM-5 - RM-5 - RT-4 - RM-5 - RT-4 - RM-5 - RT-4 - RM-5 - PD 11: - RM-5 - PO 12: - RM-5 - RM | 4 GRAND BOULEVARD 4 GRAND BOULEVARD 4 GRAND BOULEVARD 4 NEAR SOUTH SIDE 4 OAKLAND 4 OAKLAND 4 GRAND BOULEVARD 4 GRAND BOULEVARD 4 GRAND BOULEVARD 4 OAKLAND 6 GRAND BOULEVARD 4 OAKLAND 6 GRAND BOULEVARD 6 GRAND BOULEVARD 6 GRAND BOULEVARD 7 GRAND BOULEVARD 7 GRAND BOULEVARD 8 GRAND BOULEVARD 9 OAKLAND 9 GRAND BOULEVARD 9 OAKLAND 9 OAKLAND 9 OAKLAND 9 OAKLAND 9 GRAND BOULEVARD 9 OAKLAND 9 OAKLAND 9 OAKLAND 9 OAKLAND 9 GRAND BOULEVARD 9 OAKLAND | Partially Verified - Partially | 3/25/1983 - |
| 17-35-103-013-0000 20-03-219-016-20000 20-03-219-014-0000 20-03-219-014-0000 17-27-201-006-0000 20-03-219-014-0000 17-35-101-075-0000 20-03-219-025-0000 17-34-410-008-0000 20-03-219-025-0000 17-34-410-007-0000 17-27-409-067-0000 20-10-214-032-0000 20-10-214-032-0000 20-10-215-003-2000 20-10-215-003-2000 20-10-215-003-2000 17-34-410-017-0000 17-34-410-017-0000 17-34-410-017-0000 20-03-215-038-0000 17-35-101-007-0000 20-03-211-007-0000 20-03-211-007-0000 20-03-211-007-0000 20-03-211-009-0000 20-03-211-009-0000 20-03-211-009-0000 20-03-211-009-0000 20-03-211-009-0000 20-03-210-008-0000 20-03-210-008-0000 | 868 E OAKWOOD BLVD 664 E 46TH ST 3923 S VINCENNES AVE 709 E BOWEN AVE 2301 S DR MARTIN LUTHER KING JR DR 4141 S DREXEL BLVD 3800 S LAKE PARK AVE 4644 S EVANS AVE 706 E 42ND ST 3615 S ELLIS AVE 638 E 44TH ST 3613 S ELLIS AVE 2930 S ELLIS AVE 4823 S EVANS AVE 4823 S EVANS AVE 4850 S ST LAWRENCE AVE 4811 S LANGLEY AVE 4720 S EVANS AVE 309 S STATE ST 4304 S GREENWOOD AVE 3637 S ELLIS AVE 4314 S EVANS AVE 7313 S ELLIS AVE 4314 S EVANS AVE 4314 S EVANS AVE 4315 S LANGLEY AVE 4314 S EVANS AVE 4314 S EVANS AVE 5373 S ELLIS AVE 4314 S EVANS AVE 5373 S ELLIS AVE 43713 S ELLIS AVE | Owned by City | - RM-5 - RT-4 - PD 33 - RM-5 - PO 111 - RM-5 - PO 5-2 - RM-5 - RM | 4 GRAND BOULEVARD 4 GRAND BOULEVARD 4 GRAND BOULEVARD 4 GRAND BOULEVARD 4 OAKLAND 4 OAKLAND 4 GRAND BOULEVARD 4 OAKLAND 4 GRAND BOULEVARD 4 OAKLAND 6 GRAND BOULEVARD 6 OAKLAND 7 OAKLAND 7 OAKLAND 8 OOLLEVARD 9 OAKLAND 8 OOLLEVARD 9 OAKLAND 10 OOLLEVARD 11 GRAND BOULEVARD 12 GRAND BOULEVARD 13 GRAND BOULEVARD 14 GRAND BOULEVARD 15 GRAND BOULEVARD 16 GRAND BOULEVARD 17 OAKLAND 18 OAKLAND 19 OAKLAND | Partially Verified - | 3/25/1983 |
| 17-35-103-013-0000 20-03-419-037-0000 20-03-219-016-62-0000 20-03-219-014-0000 17-27-201-005-0000 20-02-13-025-0000 17-35-101-075-0000 20-03-219-025-0000 17-34-410-008-0000 20-03-404-041-0000 17-27-409-067-0000 20-10-214-032-0000 20-10-213-005-0000 20-10-213-005-0000 20-10-213-005-0000 17-34-410-00000 20-10-213-005-0000 20-10-213-005-0000 20-10-213-005-0000 17-34-410-038-0000 20-02-03-303-0000 17-35-101-007-0000 20-10-213-017-0000 20-10-213-017-0000 20-10-213-017-0000 20-10-213-017-0000 20-10-213-017-0000 20-10-213-017-0000 20-03-211-009-0000 20-03-211-009-0000 20-03-03-021-0000 20-03-03-011-0000 20-03-03-011-0000 20-03-03-011-0000 20-03-03-025-0000 | 868 E OAKWOOD BLVD 664 E 46TH ST 3923 S VINCENNES AVE 709 E BOWEN AVE 2301 S DR MARTIN LUTHER KING JR DR 4141 S DREKEB BLVD 3800 S LAKE PARK AVE 4644 S EVANS AVE 706 E 42ND ST 3615 S ELLIS AVE 638 E 44TH ST 3613 S ELLIS AVE 2930 S ELLIS AVE 4823 S EVANS AVE 4823 S EVANS AVE 4850 S ST LAWRENCE AVE 4811 S LANGLEY AVE 4870 S EVANS AVE 309 S STATE ST 4304 S GREENWOOD AVE 3637 S ELLIS AVE 4314 S EVANS AVE 4314 S EVANS AVE 4315 S S TLAGER ST 4304 S GREENWOOD AVE 4367 S ELLIS AVE 4314 S EVANS AVE 4314 S EVANS AVE 5758 E 37TH ST 3982 S ELLIS AVE 4871 S LANGLEY AVE 4871 S LANGLEY AVE 4875 S LANGLEY AVE 4875 S LONGLEY AVE 4875 S S TH ST 3975 S OREKEL BLVD 4533 S EVANS AVE 40333 S EVANS AVE 40333 S EVANS AVE | Owned by City | - RM-5 - RT-4 - RM-5 - RT-5 - RM-5 - RM-5 - RM-5 - RM-5 - RT-4 - RM-5 - RT-4 - RM-5 - RT-4 - RM-5 - | 4 GRAND BOULEVARD 4 GRAND BOULEVARD 4 GRAND BOULEVARD 4 GRAND BOULEVARD 4 OAKLAND 4 OAKLAND 4 GRAND BOULEVARD 4 GRAND BOULEVARD 4 GRAND BOULEVARD 4 OAKLAND 3 DOUGLAS 4 GRAND BOULEVARD 6 GRAND BOULEVARD 7 GRAND BOULEVARD 9 GRAND BOULEVARD 1 GRAND BOULEVARD 1 GRAND BOULEVARD 1 GRAND BOULEVARD 2 GRAND BOULEVARD 3 OAKLAND 4 OAKLAND 4 OAKLAND 5 OAKLAND 5 OAKLAND 5 OAKLAND 6 GRAND BOULEVARD 7 OAKLAND 7 OAKLAND 7 OAKLAND 8 GRAND BOULEVARD 8 OAKLAND 9 OAKLAND | Partially Verified - Partially | 3/25/1983 - |
| 17-35-103-013-0000 20-03-219-01-062-0000 20-03-219-014-0000 17-27-201-006-0000 20-03-219-014-0000 17-35-101-075-0000 20-03-219-03-0000 20-03-219-03-0000 20-03-219-03-0000 17-34-410-008-0000 17-34-410-008-0000 17-34-410-007-0000 17-27-409-067-0000 20-10-210-033-0000 20-10-210-033-0000 20-10-210-033-0000 20-10-210-033-0000 20-10-210-033-0000 20-10-210-033-0000 20-10-210-033-0000 20-10-210-033-0000 20-10-210-033-0000 20-10-210-033-0000 20-10-213-017-0000 20-03-217-004-0000 20-03-217-004-0000 20-03-211-007-0000 20-03-211-007-0000 20-03-211-007-0000 20-03-404-0022-0000 20-03-420-011-0000 20-03-219-011-0000 20-03-219-011-0000 20-03-219-011-0000 20-03-219-011-0000 20-03-219-011-0000 20-03-219-011-0000 | 868 E OAKWOOD BLVD 664 E 46TH ST 3923 S VINCENNES AVE 709 E BOWEN AVE 2301 S DR MARTIN LUTHER KING JR DR 4141 S DREXEL BLVD 3800 S LAKE PARK AVE 4644 S EVANS AVE 706 E 42ND ST 3615 S ELLIS AVE 638 E 44TH ST 3613 S ELLIS AVE 2930 S ELLIS AVE 4823 S EVANS AVE 4153 S VINCENNES AVE 4850 S ST LAWRENCE AVE 4811 S LANGLEY AVE 4720 S EVANS AVE 4720 S EVANS AVE 4314 S EVANS AVE 303 S STATE ST 3982 S ELLIS AVE 4314 S EVANS AVE 4314 S EVANS AVE 4315 S LANGLEY AVE 4314 S EVANS AVE 5637 S ELLIS AVE 4314 S EVANS AVE 758 E 37TH ST 3982 S ELLIS AVE 4847 S LANGLEY AVE 4517 S LAKE PARK AVE 705 E 40TH ST 3975 S DREXEL BLVD 4533 S EVANS AVE | Owned by City | - RM-5 - RT-4 - PD 33 - RM-5 - PD 11: - RM-5 - PO 5-2 - RM-5 - RM | 4 GRAND BOULEVARD 4 GRAND BOULEVARD 4 GRAND BOULEVARD 4 NEAR SOUTH SIDE 4 OAKLAND 4 OAKLAND 4 GRAND BOULEVARD 4 GRAND BOULEVARD 4 GRAND BOULEVARD 4 OAKLAND 6 GRAND BOULEVARD 4 OAKLAND 6 GRAND BOULEVARD 6 GRAND BOULEVARD 6 GRAND BOULEVARD 7 GRAND BOULEVARD 8 GRAND BOULEVARD 9 OAKLAND | Partially Verified - Unverified - Partially Verified - | 3/25/1983 - |
| 17-35-103-013-0000 20-03-219-016-20000 20-03-219-014-0000 20-03-219-014-0000 17-27-201-006-0000 20-03-219-014-0000 17-35-101-075-0000 20-03-219-025-0000 17-34-31-008-0000 20-03-219-025-0000 17-34-410-007-0000 17-27-409-067-0000 20-10-214-032-0000 20-10-214-032-0000 20-10-215-001-0000 20-10-215-001-0000 17-34-410-017-0000 17-34-410-017-0000 20-10-215-001-0000 17-34-321-004-0000 20-03-217-004-0000 20-03-215-004-0000 20-03-215-004-0000 20-03-211-007-0000 20-03-211-007-0000 20-03-211-009-0000 20-03-211-009-0000 20-03-211-009-0000 20-03-211-009-0000 20-03-240-011-0000 20-03-240-011-0000 20-03-240-011-0000 20-03-240-011-0000 20-03-240-011-0000 20-03-210-0000000 20-03-210-00000000 20-03-210-000000000000000000000000000000 | 868 E OAKWOOD BLVD 664 E 46TH ST 3923 S VINCENNES AVE 709 E BOWEN AVE 2301 S DR MARTIN LUTHER KING JR DR 4141 S DREXEL BLVD 3800 S LAKE PARK AVE 4644 S EVANS AVE 706 E 42ND ST 3615 S ELLIS AVE 638 E 44TH ST 3613 S ELLIS AVE 2930 S ELLIS AVE 4823 S EVANS AVE 4823 S EVANS AVE 4850 S ST LAWRENCE AVE 4811 S LANGLEY AVE 4720 S EVANS AVE 309 S STATE ST 4304 S GREENWOOD AVE 3637 S ELLIS AVE 3713 S ELLIS AVE 4314 S EVANS AVE 4314 S EVANS AVE 4315 LIS AVE 4314 S EVANS AVE 586 S ST LLIS AVE 4314 S EVANS AVE 7313 S ELLIS AVE 4314 S EVANS AVE 7313 S ELLIS AVE 4315 S LANGLEY AVE 4517 S LAKE PARK AVE 705 E 40TH ST 3982 S ELLIS AVE 4446 S UNIVERSITY AVE 4446 S UNIVERSITY AVE 4446 S UNIVERSITY AVE 4446 S UNIVERSITY AVE 4153 S LEVANS AVE | Owned by City | - RM-5 - RT-4 - PD 33 - RM-5 - PO 11: - RM-5 - PO 5-2 - RM-5 - RM | 4 GRAND BOULEVARD 4 GRAND BOULEVARD 4 GRAND BOULEVARD 4 GRAND BOULEVARD 7 OAKLAND 4 OAKLAND 4 GRAND BOULEVARD 4 GRAND BOULEVARD 4 GRAND BOULEVARD 4 GRAND BOULEVARD 6 GRAND BOULEVARD 6 GRAND BOULEVARD 7 OAKLAND 7 OAKLAND 8 GRAND BOULEVARD 9 GRAND BOULEVARD 9 GRAND BOULEVARD 1 GRAND BOULEVARD 1 GRAND BOULEVARD 1 GRAND BOULEVARD 1 GRAND BOULEVARD 2 GRAND BOULEVARD 3 GRAND BOULEVARD 4 GRAND BOULEVARD 4 OAKLAND 5 GRAND BOULEVARD 6 GRAND BOULEVARD 7 OAKLAND 7 OAKLAND 8 GRAND BOULEVARD 9 OAKLAND 9 OAKLAND 9 OAKLAND 9 OAKLAND 9 OAKLAND 9 GRAND BOULEVARD 9 OAKLAND 9 OAKLAND 9 GRAND BOULEVARD 9 OAKLAND | Partially Verified - Partially | 3/25/1983 - |
| 17-35-103-013-0000 20-03-219-013-0000 20-03-219-014-0000 20-03-219-014-0000 17-27-201-006-0000 20-03-219-013-025-0000 17-35-101-075-0000 20-03-219-025-0000 17-34-410-008-0000 20-03-219-025-0000 17-34-410-008-0000 20-03-404-00000 20-03-219-0000 20-10-219-03-0000 20-10-219-03-0000 20-10-219-03-0000 20-10-219-03-0000 20-10-219-03-0000 20-10-219-03-0000 20-10-219-03-0000 17-34-410-017-0000 20-03-03-05-0000 17-34-410-017-0000 20-03-03-0000 17-34-10-0000 20-03-03-0000 20-03-03-0000 20-03-03-0000 20-03-03-0000 20-03-03-0000 20-03-03-0000 20-03-03-0000 20-03-03-03-0000 20-03-03-03-0000 20-03-219-010-0000 20-03-219-010-0000 20-03-219-010-0000 20-03-219-010-0000 20-03-219-010-0000 20-03-219-010-0000 20-03-219-010-0000 20-03-219-010-0000 20-03-219-010-0000 20-03-219-010-0000 20-03-219-010-0000 20-03-219-010-0000 20-03-219-010-0000 | 868 E OAKWOOD BLVD 664 E 46TH ST 3923 S VINCENNES AVE 709 E BOWEN AVE 2301 S DR MARTIN LUTHER KING JR DR 4141 S DREXEL BLVD 3800 S LAKE PARK AVE 4644 S EVANS AVE 706 E 42ND ST 3615 S ELLIS AVE 638 E 44TH ST 3613 S ELLIS AVE 4823 S EVANS AVE 4833 S EVANS AVE 4850 S ST LAWRENCE AVE 4850 S ST LAWRENCE AVE 4811 S LANGLEY AVE 4720 S EVANS AVE 4720 S EVANS AVE 3637 S ELLIS AVE 4840 S S ST LAWRENCE AVE 4813 S LANGLEY AVE 4720 S EVANS AVE 758 E 37TH ST 3982 S ELLIS AVE 4847 S LANGLEY AVE 4517 S LAKE PARK AVE 758 E 37TH ST 3975 S CELLIS AVE 4847 S LANGLEY AVE 4517 S LAKE PARK AVE 705 E 40TH ST 3975 S DREXEL BLVD 4533 S EVANS AVE 4446 S UNIVERSITY AVE 4153 S LANGLEY AVE 4153 S LANGLEY AVE 4153 S LANGLEY AVE 4153 S LANGLEY AVE | Owned by City | - RM-5 - RT-4 - RM-5 - RM-5 - RM-5 - RM-5 - RM-5 - RM-5 - RT-4 - RM-5 - RT-4 - RM-5 - | 4 GRAND BOULEVARD 4 GRAND BOULEVARD 4 GRAND BOULEVARD 4 GRAND BOULEVARD 4 OAKLAND 4 OAKLAND 4 GRAND BOULEVARD 4 GRAND BOULEVARD 4 GRAND BOULEVARD 4 OAKLAND 3 DOUGLAS 5 GRAND BOULEVARD 4 GRAND BOULEVARD 6 GRAND BOULEVARD 7 GRAND BOULEVARD 9 GRAND BOULEVARD 1 GRAND BOULEVARD 1 GRAND BOULEVARD 1 GRAND BOULEVARD 2 GRAND BOULEVARD 3 OAKLAND 4 OAKLAND 4 OAKLAND 5 OAKLAND 5 OAKLAND 6 GRAND BOULEVARD 7 OAKLAND 7 OAKLAND 7 OAKLAND 8 GRAND BOULEVARD 9 OAKLAND 9 OAKLAND 9 GRAND BOULEVARD 9 OAKLAND | Partially Verified - Partially | 3/25/1983 - |
| 17-35-103-013-0000 20-03-219-01-062-0000 20-03-219-014-0000 17-27-201-006-0000 20-03-219-014-0000 17-35-101-075-0000 20-03-219-025-0000 17-35-101-075-0000 20-03-219-025-0000 17-34-410-008-0000 20-03-219-025-0000 17-34-410-007-0000 17-27-409-067-0000 20-10-210-033-0000 20-10-210-033-0000 20-10-210-033-0000 20-10-210-033-0000 20-10-210-033-0000 20-10-210-033-0000 20-10-210-033-0000 20-10-210-033-0000 20-10-210-033-0000 20-10-213-017-0000 20-03-217-004-0000 20-03-217-004-0000 20-03-217-004-0000 20-03-217-005-0000 20-03-217-005-0000 20-03-211-007-0000 20-03-211-007-0000 20-03-219-010-0000 20-03-219-010-0000 20-03-219-010-0000 20-03-219-010-0000 20-03-219-010-0000 20-03-219-010-0000 20-03-219-010-0000 20-03-219-010-0000 20-03-219-010-0000 20-03-215-010-0000 20-03-215-010-0000 20-03-215-010-0000 20-03-215-010-0000 20-03-215-010-0000 20-03-215-010-0000 20-03-215-010-0000 20-03-225-014-0000 20-03-215-010-0000 | 868 E OAKWOOD BLVD 664 E 46TH ST 3923 S VINCENNES AVE 709 E BOWEN AVE 2301 S DR MARTIN LUTHER KING JR DR 4141 S DREXEL BLVD 3800 S LAKE PARK AVE 4644 S EVANS AVE 706 E 42ND ST 3615 S ELLIS AVE 638 E 44TH ST 3613 S ELLIS AVE 2930 S ELLIS AVE 4823 S EVANS AVE 4153 S VINCENNES AVE 4850 S ST LAWRENCE AVE 4811 S LANGLEY AVE 4712 S EVANS AVE 4720 S EVANS AVE 4720 S EVANS AVE 4731 S ELLIS AVE 309 S STATE ST 3982 S ELLIS AVE 4314 S EVANS AVE 4314 S EVANS AVE 4315 S ELLIS AVE 4314 S EVANS AVE 4315 S EVANS AVE 4315 S ELLIS AVE 4315 S EVANS AVE 4315 S EVANS AVE 4315 S EVANS AVE 4315 S EVANS AVE 4315 S ELLIS AVE 4315 S EVANS AVE 4315 S EVANS AVE 4315 S ELLIS AVE 4315 S EVANS AVE 4315 S ELLIS AVE 4315 S ELLIS AVE 4315 S EVANS AVE 4517 S LAKE PARK AVE 705 E 40TH ST 3975 S DREXEL BLVD 4533 S EVANS AVE 4446 S UNIVERSITY AVE 4153 S LANGLEY AVE 1030 E 41ST PL 1237 S CHAMPLAIN AVE | Owned by City | - RM-5 - RT-4 - PD 33 - RM-5 - PO 13 - RM-5 - PO 13 - RM-5 - PO 14 - RM-5 - RM- | 4 GRAND BOULEVARD 4 GRAND BOULEVARD 4 GRAND BOULEVARD 4 GRAND BOULEVARD 4 OAKLAND 4 OAKLAND 4 GRAND BOULEVARD 4 GRAND BOULEVARD 4 GRAND BOULEVARD 4 OAKLAND 6 GRAND BOULEVARD 6 GRAND BOULEVARD 7 OAKLAND 7 OAKLAND 7 OAKLAND 7 OAKLAND 8 OAKLAND 8 OAKLAND 9 OAKLAND 9 OAKLAND 9 OAKLAND 1 OAKLAND | Partially Verified - | 3/25/1983 - |
| 17-35-103-013-0000 20-03-219-013-0000 20-03-219-014-0000 20-03-219-014-0000 17-27-201-006-0000 20-03-219-013-025-0000 17-35-101-075-0000 20-03-219-025-0000 17-34-410-008-0000 20-03-219-025-0000 17-34-410-008-0000 20-03-404-00000 20-03-219-0000 20-10-219-03-0000 20-10-219-03-0000 20-10-219-03-0000 20-10-219-03-0000 20-10-219-03-0000 20-10-219-03-0000 20-10-219-03-0000 17-34-410-017-0000 20-03-03-05-0000 17-34-410-017-0000 20-03-03-0000 17-34-10-0000 20-03-03-0000 20-03-03-0000 20-03-03-0000 20-03-03-0000 20-03-03-0000 20-03-03-0000 20-03-03-0000 20-03-03-03-0000 20-03-03-03-0000 20-03-219-010-0000 20-03-219-010-0000 20-03-219-010-0000 20-03-219-010-0000 20-03-219-010-0000 20-03-219-010-0000 20-03-219-010-0000 20-03-219-010-0000 20-03-219-010-0000 20-03-219-010-0000 20-03-219-010-0000 20-03-219-010-0000 20-03-219-010-0000 | 868 E OAKWOOD BLVD 664 E 46TH ST 3923 S VINCENNES AVE 709 E BOWEN AVE 2301 S DR MARTIN LUTHER KING JR DR 4141 S DREXEL BLVD 3800 S LAKE PARK AVE 4644 S EVANS AVE 706 E 42ND ST 3615 S ELLIS AVE 638 E 44TH ST 3613 S ELLIS AVE 4823 S EVANS AVE 4833 S EVANS AVE 4850 S ST LAWRENCE AVE 4850 S ST LAWRENCE AVE 4811 S LANGLEY AVE 4720 S EVANS AVE 4720 S EVANS AVE 3637 S ELLIS AVE 4840 S S ST LAWRENCE AVE 4813 S LANGLEY AVE 4720 S EVANS AVE 758 E 37TH ST 3982 S ELLIS AVE 4847 S LANGLEY AVE 4517 S LAKE PARK AVE 758 E 37TH ST 3975 S CELLIS AVE 4847 S LANGLEY AVE 4517 S LAKE PARK AVE 705 E 40TH ST 3975 S DREXEL BLVD 4533 S EVANS AVE 4446 S UNIVERSITY AVE 4153 S LANGLEY AVE 4153 S LANGLEY AVE 4153 S LANGLEY AVE 4153 S LANGLEY AVE | Owned by City | - RM-5 - RT-4 - RM-5 - RM-5 - RM-5 - RM-5 - RM-5 - RM-5 - RT-4 - RM-5 - RT-4 - RM-5 - | 4 GRAND BOULEVARD 4 GRAND BOULEVARD 4 GRAND BOULEVARD 4 GRAND BOULEVARD 4 OAKLAND 4 OAKLAND 4 GRAND BOULEVARD 4 GRAND BOULEVARD 4 GRAND BOULEVARD 4 OAKLAND 3 DOUGLAS 5 GRAND BOULEVARD 4 GRAND BOULEVARD 6 GRAND BOULEVARD 7 GRAND BOULEVARD 9 GRAND BOULEVARD 1 GRAND BOULEVARD 1 GRAND BOULEVARD 1 GRAND BOULEVARD 2 GRAND BOULEVARD 3 OAKLAND 4 OAKLAND 4 OAKLAND 5 OAKLAND 5 OAKLAND 6 GRAND BOULEVARD 7 OAKLAND 7 OAKLAND 7 OAKLAND 8 GRAND BOULEVARD 9 OAKLAND 9 OAKLAND 9 GRAND BOULEVARD 9 OAKLAND | Partially Verified - Partially | 3/25/1983 - |
| 17-35-103-013-0000 20-03-419-037-0000 20-03-219-014-0000 17-27-201-006-0000 20-03-219-014-0000 17-37-201-006-0000 20-03-219-013-025-0000 17-35-101-075-0000 20-03-219-025-0000 17-34-410-008-0000 20-03-219-025-0000 17-34-410-007-0000 20-10-214-032-0000 20-10-214-032-0000 20-10-215-003-0000 20-10-215-003-0000 20-10-215-001-0000 17-34-410-017-0000 17-34-410-017-0000 17-34-410-017-0000 20-03-217-004-0000 20-03-215-004-0000 20-03-215-005-0000 20-03-215-005-0000 20-03-211-009-0000 20-03-211-009-0000 20-03-211-009-0000 20-03-211-009-0000 20-03-211-009-0000 20-03-225-011-0000 20-03-225-011-0000 20-03-225-011-0000 20-03-225-011-0000 20-03-225-011-0000 20-03-225-011-0000 20-03-217-033-0000 20-03-225-011-0000 20-03-225-011-0000 20-03-225-011-0000 20-03-217-033-0000 20-03-217-033-0000 20-03-217-033-0000 | 868 E OAKWOOD BLVD 664 E 46TH ST 3923 S VINCENNES AVE 709 E BOWEN AVE 2301 S DR MARTIN LUTHER KING JR DR 4141 S DREXEL BLVD 3800 S LAKE PARK AVE 4644 S EVANS AVE 706 E 42ND ST 3615 S ELLIS AVE 638 E 44TH ST 3613 S ELLIS AVE 2930 S ELLIS AVE 4823 S EVANS AVE 4823 S EVANS AVE 4823 S EVANS AVE 4850 S ST LAWRENCE AVE 4811 S LANGLEY AVE 4720 S EVANS AVE 309 S STATE ST 4304 S GREENWOOD AVE 3637 S ELLIS AVE 3713 S ELLIS AVE 4314 S EVANS AVE 728 E 37TH ST 3982 S ELLIS AVE 4715 S LANGELY AVE 475 S LANGELY AVE 475 S E AVE 475 S LANGLEY AVE 475 S DREXE BLVD 4553 S DREXE BLVD 4553 S EVANS AVE 1037 S CRESHIVE AVE 4446 S UNIVERSITY AVE 4446 S UNIVERSITY AVE 4153 S LANGLEY AVE 1030 E 41ST PL 4237 S CHAMPLAIN AVE 4292 S FORRESTUILLE AVE 4145 S VINCENNES AVE | Owned by City | - RM-5 - RT-4 - PD 33 - RM-5 - PO 11: - RM-5 - PO 5-2 - RM-5 - RM | 4 GRAND BOULEVARD 4 GRAND BOULEVARD 4 GRAND BOULEVARD 4 GRAND BOULEVARD 4 OAKLAND 4 OAKLAND 4 GRAND BOULEVARD 4 GRAND BOULEVARD 4 GRAND BOULEVARD 4 OAKLAND 3 4 DOUGLAS 4 GRAND BOULEVARD 4 GRAND BOULEVARD 6 GRAND BOULEVARD 6 GRAND BOULEVARD 7 GRAND BOULEVARD 8 GRAND BOULEVARD 9 GRAND BOULEVARD 9 GRAND BOULEVARD 1 GRAND BOULEVARD 1 GRAND BOULEVARD 1 GRAND BOULEVARD 2 GRAND BOULEVARD 3 GRAND BOULEVARD 4 GRAND BOULEVARD 4 GRAND BOULEVARD 5 GRAND BOULEVARD 6 GRAND BOULEVARD 7 OAKLAND 7 OAKLAND 8 GRAND BOULEVARD 9 OAKLAND 9 GRAND BOULEVARD 9 OAKLAND 9 GRAND BOULEVARD | Partially Verified - Partially | 3/25/1983 - |
| 17-35-103-013-0000 20-03-219-010-02-0000 20-03-219-014-0000 17-27-201-006-0000 20-03-219-014-0000 17-35-101-075-0000 20-03-219-013-0000 20-03-219-025-0000 17-34-410-008-0000 20-03-219-025-0000 17-34-410-008-0000 20-03-40-401-0000 17-27-409-067-0000 20-10-210-033-0000 20-10-213-006-0000 20-10-213-006-0000 20-10-213-006-0000 20-10-213-006-0000 20-10-213-006-0000 20-10-213-006-0000 20-10-213-006-0000 20-10-213-006-0000 20-10-213-006-0000 20-10-213-006-0000 20-10-213-006-0000 20-03-410-0000 20-03-410-0000 20-03-410-0000 20-03-219-0000 20-03-219-0000 20-03-219-0000 20-03-219-0000 20-03-219-0000 20-03-219-0000 20-03-219-010-0000 20-03-219-010-0000 20-03-219-010-0000 20-03-219-010-0000 20-03-219-010-0000 20-03-219-010-0000 20-03-219-010-0000 20-03-219-010-0000 20-03-219-010-0000 20-03-219-010-0000 20-03-217-034-0000 20-03-217-034-0000 20-03-217-034-0000 | 868 E OAKWOOD BLVD 664 E 46TH ST 3923 S VINCENNES AVE 709 E BOWEN AVE 2301 S DR MARTIN LUTHER KING JR DR 4141 S DREXEL BLVD 3800 S LAKE PARK AVE 4644 S EVANS AVE 706 E 42ND ST 3615 S ELLIS AVE 638 E 44TH ST 3613 S ELLIS AVE 2930 S ELLIS AVE 4823 S EVANS AVE 4153 S VINCENNES AVE 4850 S ST LAWRENCE AVE 4850 S ST LAWRENCE AVE 4811 S LANGLEY AVE 4720 S EVANS AVE 3637 S ELLIS AVE 4720 S EVANS AVE 4720 S EVANS AVE 4721 S EVANS AVE 4725 S EVANS AVE 4725 S EVANS AVE 4726 S EVANS AVE 4727 S EVANS AVE 4728 S EVANS AVE 4728 S EVANS AVE 4729 S ELLIS AVE 4729 S ELLIS AVE 4729 S EVANS AVE 4720 S EVANS AVE 47 | Owned by City | - RM-5 - RT-4 - RM-5 - RM-5 - RM-5 - RM-5 - RM-5 - RM-5 - RT-4 - RM-5 - RT-4 - RM-5 - | 4 GRAND BOULEVARD 4 GRAND BOULEVARD 4 GRAND BOULEVARD 4 GRAND BOULEVARD 4 OAKLAND 4 OAKLAND 4 GRAND BOULEVARD 4 GRAND BOULEVARD 4 GRAND BOULEVARD 4 OAKLAND 3 DOUGLAS 4 GRAND BOULEVARD 6 GRAND BOULEVARD 7 GRAND BOULEVARD 9 GRAND BOULEVARD 1 GRAND BOULEVARD 1 GRAND BOULEVARD 1 GRAND BOULEVARD 2 OAKLAND 4 OAKLAND 4 OAKLAND 5 OAKLAND 5 OAKLAND 6 GRAND BOULEVARD 7 OAKLAND 7 OAKLAND 7 OAKLAND 8 GRAND BOULEVARD 9 OAKLAND 9 OAKLAND 9 GRAND BOULEVARD 9 OAKLAND 9 | Partially Verified - Partially | 3/25/1983 - |
| 17-35-103-013-0000 20-03-219-016-20000 20-03-219-014-0000 17-27-201-006-0000 20-03-219-014-0000 17-35-101-075-0000 20-03-219-025-0000 17-35-101-075-0000 20-03-219-025-0000 17-34-410-008-0000 20-03-219-025-0000 17-34-410-007-0000 17-27-409-067-0000 20-10-210-033-0000 20-10-210-033-0000 20-10-210-033-0000 20-10-210-033-0000 20-10-210-033-0000 20-10-210-033-0000 20-10-210-033-0000 20-10-210-033-0000 20-10-210-033-0000 20-10-210-033-0000 20-10-213-005-0000 17-34-410-017-0000 20-03-305-020-0000 17-35-101-007-0000 20-03-211-009-0000 20-03-211-009-0000 20-03-219-010-0000 20-03-219-010-0000 20-03-219-010-0000 20-03-219-010-0000 20-03-219-010-0000 20-03-219-010-0000 20-03-219-010-0000 20-03-219-010-0000 20-03-219-010-0000 20-03-217-035-0000 20-03-217-035-0000 20-03-217-035-0000 20-03-217-035-0000 20-03-217-035-0000 20-03-217-035-0000 20-03-217-035-0000 20-03-217-035-0000 20-03-217-035-0000 | 868 E OAKWOOD BLVD 664 E 46TH ST 3923 S VINCENNES AVE 709 E BOWEN AVE 2301 S DR MARTIN LUTHER KING JR DR 4141 S DREXEL BLVD 3800 S LAKE PARK AVE 4644 S EVANS AVE 706 E 42ND ST 3615 S ELLIS AVE 638 E 44TH ST 3613 S ELLIS AVE 2930 S ELLIS AVE 4823 S EVANS AVE 4153 S VINCENNES AVE 4850 S ST LAWRENCE AVE 4811 S LANGLEY AVE 4811 S LANGLEY AVE 4712 S EVANS AVE 4720 S EVANS AVE 4713 S FLLIS AVE 4720 S EVANS AVE 4715 S EVANS AVE 4716 S EVANS AVE 4717 S EVANS AVE 4718 S EVANS AVE 4718 S EVANS AVE 4718 S EVANS AVE 4719 S | Owned by City | - RM-5 - RT-4 - PD 33 - RM-5 - PO 13 - RM-5 - PO 13 - RM-5 | 4 GRAND BOULEVARD 4 GRAND BOULEVARD 4 GRAND BOULEVARD 4 OAKLAND 4 OAKLAND 4 GRAND BOULEVARD 4 OAKLAND 3 DOUGLAS 5 GRAND BOULEVARD 4 GRAND BOULEVARD 4 GRAND BOULEVARD 6 GRAND BOULEVARD 7 GRAND BOULEVARD 8 GRAND BOULEVARD 9 GRAND BOULEVARD 9 GRAND BOULEVARD 1 GRAND BOULEVARD 1 GRAND BOULEVARD 1 OAKLAND 1 OAKLAND 1 OAKLAND 1 OAKLAND 1 OAKLAND 1 OAKLAND 1 GRAND BOULEVARD 1 GRAND BOULEVARD 1 OAKLAND 1 OAKLAND 1 GRAND BOULEVARD 1 GRAND BOULEVARD 1 OAKLAND 1 GRAND BOULEVARD 1 GRAND BOULEVARD 1 OAKLAND 1 GRAND BOULEVARD 1 OAKLAND 1 GRAND BOULEVARD 1 OAKLAND | Partially Verified - Partially | 3/25/1983 - |
| 17-35-103-013-0000 20-03-219-016-20000 20-03-219-014-0000 17-27-201-006-0000 20-03-219-014-0000 17-35-101-075-0000 20-03-219-035-0000 17-35-101-075-0000 20-03-219-025-0000 17-34-410-008-0000 20-03-219-025-0000 17-34-410-007-0000 17-27-409-067-0000 20-10-214-032-0000 20-10-214-032-0000 20-10-210-033-0000 20-10-210-033-0000 20-10-210-033-0000 20-10-210-033-0000 20-10-210-033-0000 20-10-210-033-0000 20-10-210-033-0000 20-10-210-033-0000 20-10-210-033-0000 20-10-210-033-0000 20-10-210-033-0000 20-03-215-004-0000 20-03-215-005-0000 20-03-215-005-0000 20-03-219-010-0000 20-03-219-010-0000 20-03-219-010-0000 20-03-219-010-0000 20-03-219-010-0000 20-03-217-035-0000 20-03-217-035-0000 20-03-217-035-0000 20-03-217-035-0000 20-03-217-035-0000 20-03-225-010-0000 20-03-225-010-0000 20-03-225-010-0000 20-03-225-0000 20-03-225-0000 20-03-225-0000 20-03-225-0000 20-03-225-0000 20-03-225-0000 20-03-225-0000 20-03-225-0000 20-03-225-0000 20-03-225-0000 20-03-225-0000 20-03-225-0000 20-03-225-0000 20-03-225-0000 20-03-225-0000 20-03-225-0000 20-03-225-0000 20-03-225-0000 20-03-225-0000 20-03-225-0000 20-03-225-0000 20-03-225-0000 20-03-225-0000 20-03-225-0020 20-03-225-0000 20-03-225-0000 20-03-225-0000 20-03-225-0000 20-03-225-0000 20-03-225-0000 20-03-225-0000 20-03-225-0000 | 868 E OAKWOOD BLVD 664 E 46TH ST 3923 S VINCENNES AVE 709 E BOWEN AVE 2301 S DR MARTIN LUTHER KING JR DR 4141 S DREXEL BLVD 3800 S LAKE PARK AVE 4644 S EVANS AVE 706 E 42ND ST 3615 S ELLIS AVE 638 E 44TH ST 3613 S ELLIS AVE 2930 S ELLIS AVE 4823 S EVANS AVE 4153 S VINCENNES AVE 4850 S ST LAWRENCE AVE 4850 S ST LAWRENCE AVE 4811 S LANGLEY AVE 4720 S EVANS AVE 4720 S EVANS AVE 309 S STATE ST 3940 S S TERM STATE 3982 S ELLIS AVE 4314 S EVANS AVE 4314 S EVANS AVE 4315 LANGLEY AVE 4314 S EVANS AVE 4315 S S TAR ST 3982 S ELLIS AVE 4314 S EVANS AVE 4315 S EVANS AVE 4315 S ELLIS AVE 4315 S EVANS AVE 4315 S ELLIS AVE 4315 S EVANS AVE 4517 S LAKE PARK AVE 705 E 40TH ST 375 S DREXEL BLVD 4533 S EVANS AVE 4446 S UNIVERSITY AVE 1433 S LANGLEY AVE 1030 E 41ST PL 4237 S CHAMPLAIN AVE 4926 S FORRESTVILLE AVE 4145 S VINCENNES AVE 640 E 4 3RD ST 4000 S LAKE PARK AVE 4610 S LANGLEY AVE 4610 S LANGLEY AVE | Owned by City | - RM-5 - RT-4 - PD 33 - RM-5 - PO 12 - RM-5 - PO 12 - RM-5 - RT-4 - RT-4 - RM-5 - RT-4 - RM-5 - RT-4 - RT-5 - RT-4 - RT-5 - RT-5 - RT-4 - RT-5 - RT-4 - RT-4 - RT-5 - RT-4 - RT-4 - RT-4 - RT-5 - RT-5 - RT-6 - RT-7 | 4 GRAND BOULEVARD 4 GRAND BOULEVARD 4 GRAND BOULEVARD 4 GRAND BOULEVARD 4 OAKLAND 4 OAKLAND 4 GRAND BOULEVARD 4 GRAND BOULEVARD 6 GRAND BOULEVARD 6 GRAND BOULEVARD 7 GRAND BOULEVARD 8 GRAND BOULEVARD 9 GRAND BOULEVARD 9 GRAND BOULEVARD 9 GRAND BOULEVARD 1 GRAND BOULEVARD 1 GRAND BOULEVARD 1 GRAND BOULEVARD 1 GRAND BOULEVARD 2 GRAND BOULEVARD 3 GRAND BOULEVARD 4 GRAND BOULEVARD 5 GRAND BOULEVARD 6 GRAND BOULEVARD 7 GRAND BOULEVARD 8 GRAND BOULEVARD 9 GRAND BOULEVARD | Partially Verified - Partially | 3/25/1983 - |
| 17-35-103-013-0000 20-03-219-016-2000 20-03-219-014-0000 17-27-201-006-0000 20-03-219-014-0000 17-37-201-006-0000 20-03-219-014-0000 20-03-219-025-0000 17-34-31-01-075-0000 20-03-219-025-0000 17-34-410-008-0000 20-03-219-025-0000 20-10-214-032-0000 20-10-214-032-0000 20-10-210-033-0000 20-10-210-033-0000 20-10-215-001-0000 20-10-215-001-0000 21-34-321-004-0000 20-03-217-004-0000 20-03-217-004-0000 20-03-215-001-0000 17-34-410-017-0000 20-03-013-038-0000 17-35-101-007-0000 20-10-213-018-0000 20-03-211-019-0000 20-03-211-019-0000 20-03-211-019-0000 20-03-219-011-0000 20-03-225-014-0000 20-03-225-014-0000 20-03-225-014-0000 20-03-225-013-0000 20-03-217-034-0000 20-03-217-034-0000 20-03-217-034-0000 20-03-217-034-0000 20-03-217-034-0000 20-03-217-034-0000 20-03-217-034-0000 20-03-219-010-0000 20-03-219-010-0000 20-03-219-010-0000 20-03-219-010-0000 20-03-219-010-0000 20-03-219-010-0000 | 868 E OAKWOOD BLVD 664 E 46TH ST 3923 S VINCENNES AVE 709 E BOWEN AVE 2301 S DR MARTIN LUTHER KING JR DR 4141 S DREXEL BLVD 3800 S LAKE PARK AVE 4644 S EVANS AVE 706 E 42ND ST 3615 S ELLIS AVE 638 E 44TH ST 3613 S ELLIS AVE 2930 S ELLIS AVE 4823 S EVANS AVE 4823 S EVANS AVE 4823 S EVANS AVE 4823 S EVANS AVE 4850 S ST LAWRENCE AVE 4811 S LANGLEY AVE 4871 S STATE ST 4304 S GREENWOOD AVE 3637 S ELLIS AVE 3713 S ELLIS AVE 4314 S EVANS AVE 720 S EVANS AVE 7313 S ELLIS AVE 7313 S ELLIS AVE 4314 S EVANS AVE 7313 S ELLIS AVE 4314 S EVANS AVE 7313 S ELLIS AVE 4314 S EVANS AVE 7313 S ELLIS AVE 4315 S LANGLEY AVE 4517 S LAKE PARK AVE 705 E 40TH ST 706 E 40TH ST 7 | Owned by City | - RM-5 - RT-4 - P33-3 - RM-5 - P05-2 - RM-5 | 4 GRAND BOULEVARD 4 GRAND BOULEVARD 4 GRAND BOULEVARD 4 GRAND BOULEVARD 4 OAKLAND 4 OAKLAND 4 GRAND BOULEVARD 4 GRAND BOULEVARD 4 GRAND BOULEVARD 4 OAKLAND 3 DOUGLAS 4 GRAND BOULEVARD 4 GRAND BOULEVARD 6 GRAND BOULEVARD 6 GRAND BOULEVARD 7 GRAND BOULEVARD 8 GRAND BOULEVARD 9 GRAND BOULEVARD 9 GRAND BOULEVARD 9 GRAND BOULEVARD 1 GRAND BOULEVARD 1 GRAND BOULEVARD 1 GRAND BOULEVARD 2 GRAND BOULEVARD 3 GRAND BOULEVARD 4 GRAND BOULEVARD 5 GRAND BOULEVARD 6 GRAND BOULEVARD 7 OAKLAND 7 OAKLAND 7 OAKLAND 8 GRAND BOULEVARD 9 OAKLAND 9 GRAND BOULEVARD | Partially Verified - Partially | 3/25/1983 - |
| 17-35-103-013-0000 20-03-219-014-0000 20-03-219-014-0000 17-27-201-006-0000 20-03-219-014-0000 17-35-101-075-0000 20-03-219-013-0000 20-03-219-025-0000 17-34-410-008-0000 20-03-219-025-0000 17-34-410-008-0000 20-03-40-041-0000 20-10-21-032-0000 20-10-21-032-0000 20-10-21-033-0000 20-10-21-033-0000 20-10-21-033-0000 20-10-21-033-0000 20-10-21-033-0000 20-10-21-008-0000 20-10-205-021-0000 17-34-410-017-0000 20-03-31-01-007-0000 20-03-31-01-007-0000 20-03-31-01-007-0000 20-03-31-01-007-0000 20-03-21-011-0000 20-03-21-011-0000 20-03-21-011-0000 20-03-21-011-0000 20-03-21-011-0000 20-03-21-011-0000 20-03-21-011-0000 20-03-21-011-0000 20-03-21-011-0000 20-03-21-011-0000 20-03-21-011-0000 20-03-21-011-0000 20-03-21-011-0000 20-03-21-011-0000 20-03-21-011-0000 20-03-21-011-0000 20-03-21-011-0000 20-03-21-011-0000 20-03-21-011-0000 20-03-21-011-0000 20-03-21-011-0000 20-03-21-011-0000 20-03-21-011-0000 20-03-21-011-0000 20-03-21-011-0000 20-03-21-011-0000 20-03-21-011-0000 20-03-21-011-0000 20-03-21-011-0000 20-03-21-011-0000 20-03-21-011-0000 20-03-21-011-0000 20-03-21-011-0000 | 868 E OAKWOOD BLVD 664 E 46TH ST 3923 S VINCENNES AVE 709 E BOWEN AVE 2301 S DR MARTIN LUTHER KING JR DR 4141 S DREXEL BLVD 3800 S LAKE PARK AVE 4644 S EVANS AVE 706 E 42ND ST 3615 S ELLIS AVE 638 E 44TH ST 3613 S ELLIS AVE 2930 S ELLIS AVE 4823 S EVANS AVE 4153 S VINCENNES AVE 4850 S ST LAWRENCE AVE 4811 S LANGLEY AVE 4720 S EVANS AVE 4720 S EVANS AVE 4314 S EVANS AVE 4721 S EVANS AVE 4722 S ELLIS AVE 4723 S EVANS AVE 4724 S EVANS AVE 4725 E EVANS AVE 4726 S EVANS AVE 4727 S EVANS AVE 4731 S LLIS AVE 4731 S LANGLEY AVE 4731 S LANGLEY AVE 4731 S LANGLEY AVE 4732 S CHAMPLAIN AVE 4733 S CHAMPLAIN AVE 4736 S FORRESTYILLE AVE 4736 S LANGLEY AVE 4736 S LANGLEY AVE 4736 S LANGLEY AVE 4737 S LANGLEY AVE 4738 S LANGLEY AVE | Owned by City | - RM-5 - RT-4 - PD 33 - RM-5 - RM-5 - RM-5 - RM-5 - RM-5 - RT-4 - RM-5 - RT-4 - RM-5 - PO 13 - RM-5 - RT-4 - RM-5 | 4 GRAND BOULEVARD 4 GRAND BOULEVARD 4 GRAND BOULEVARD 4 GRAND BOULEVARD 4 OAKLAND 4 OAKLAND 4 GRAND BOULEVARD 4 GRAND BOULEVARD 4 GRAND BOULEVARD 4 GRAND BOULEVARD 4 OAKLAND 3 DOUGLAS 5 GRAND BOULEVARD 4 GRAND BOULEVARD 4 GRAND BOULEVARD 6 GRAND BOULEVARD 7 GRAND BOULEVARD 7 GRAND BOULEVARD 8 GRAND BOULEVARD 9 GRAND BOULEVARD 9 GRAND BOULEVARD 1 OAKLAND 1 GRAND BOULEVARD 1 GRAND BOULEVARD 1 OAKLAND 1 GRAND BOULEVARD 2 GRAND BOULEVARD 2 GRAND BOULEVARD 3 GRAND BOULEVARD 4 GRAND BOULEVARD 4 GRAND BOULEVARD 5 GRAND BOULEVARD 5 GRAND BOULEVARD 6 GRAND BOULEVARD 7 GRAND BOULEVARD 7 GRAND BOULEVARD 8 GRAND BOULEVARD 9 GRAND BOULEVARD | Partially Verified - Partially | 3/25/1983 - |
| 17-35-103-013-0000 20-03-219-016-20000 20-03-219-014-0000 17-27-201-006-0000 20-03-219-014-0000 17-35-101-075-0000 20-03-219-035-0000 17-35-101-075-0000 20-03-219-025-0000 17-34-410-008-0000 20-03-219-025-0000 17-34-410-007-0000 20-10-214-032-0000 20-10-214-032-0000 20-10-210-033-0000 20-10-210-033-0000 20-10-210-033-0000 20-10-210-033-0000 20-10-210-033-0000 20-10-210-033-0000 20-10-210-033-0000 20-10-210-033-0000 20-10-210-033-0000 20-10-210-033-0000 20-10-210-033-0000 20-10-310-0000 20-03-311-00000 20-03-211-001-0000 20-03-211-001-0000 20-03-211-001-0000 20-03-211-001-0000 20-03-211-001-0000 20-03-211-001-0000 20-03-211-001-0000 20-03-211-001-0000 20-03-211-001-0000 20-03-211-001-0000 20-03-211-001-0000 20-03-211-001-0000 20-03-211-001-0000 20-03-211-011-0000 20-03-211-011-0000 20-03-211-011-0000 20-03-211-011-0000 20-03-211-011-0000 20-03-211-011-0000 20-03-211-011-0000 20-03-211-011-0000 20-03-211-011-0000 20-03-211-011-0000 20-03-211-011-0000 20-03-211-011-0000 20-03-211-011-0000 20-03-211-011-0000 20-03-211-011-0000 20-03-211-011-0000 20-03-211-011-0000 20-03-211-011-0000 20-03-211-011-0000 20-03-211-011-0000 20-03-211-011-0000 20-03-211-011-0000 20-03-211-011-0000 20-03-211-011-0000 20-03-211-011-0000 20-03-211-011-0000 20-03-211-011-0000 20-03-211-011-0000 | 868 E OAKWOOD BLVD 664 E 46TH ST 3923 S VINCENNES AVE 709 E BOWEN AVE 2301 S DR MARTIN LUTHER KING JR DR 4141 S DREXEL BLVD 3800 S LAKE PARK AVE 4644 S EVANS AVE 706 E 42ND ST 3615 S ELLIS AVE 638 E 44TH ST 3613 S ELLIS AVE 2930 S ELLIS AVE 4823 S EVANS AVE 4153 S VINCENNES AVE 4850 S ST LAWRENCE AVE 4811 S LANGLEY AVE 4720 S EVANS AVE 309 S STATE ST 3043 S GREENWOOD AVE 3637 S ELLIS AVE 4314 S EVANS AVE 4314 S EVANS AVE 4314 S EVANS AVE 4315 S LANGLEY AVE 4314 S EVANS AVE 4315 S LANGLEY AVE 4314 S EVANS AVE 4315 S LANGLEY AVE 4315 S LANGLEY AVE 4315 S LANGLEY AVE 4315 S LANGLEY AVE 4517 S LAKE PARK AVE 705 E 40TH ST 3982 S ELLIS AVE 4415 S LANGLEY AVE 4415 S LANGLEY AVE 4517 S LAKE PARK AVE 705 E 40TH ST 10975 S DREXEL BLVD 4533 S EVANS AVE 4446 S LINIVERSITY AVE 4135 S LANGLEY AVE 1030 E 41ST PL 4237 S CHAMPLAIN AVE 4926 S FORRESTVILLE AVE 4145 S VINCENNES AVE 6400 E 41ST PL 4237 S CHAMPLAIN AVE 4926 S FORRESTVILLE AVE 4145 S LINICENNES AVE 6401 S LANGLEY AVE 4610 S LANGLEY AVE 4613 S LANGLEY AVE 4613 S LANGLEY AVE 4633 S LANGLEY AVE 4635 S LANGLEY AVE 4636 S EVANS AVE | Owned by City | - RM-5 - RT-4 - PD 33 - RM-5 - PD 11: - RM-5 - POS-2 - RM-5 - RT-4 - RT- | 4 GRAND BOULEVARD 4 GRAND BOULEVARD 4 GRAND BOULEVARD 4 GRAND BOULEVARD 4 OAKLAND 4 OAKLAND 4 GRAND BOULEVARD 4 GRAND BOULEVARD 4 OAKLAND 6 GRAND BOULEVARD 6 GRAND BOULEVARD 7 GRAND BOULEVARD 8 GRAND BOULEVARD 9 GRAND BOULEVARD 9 GRAND BOULEVARD 1 GRAND BOULEVARD 1 GRAND BOULEVARD 1 GRAND BOULEVARD 1 GRAND BOULEVARD 2 GRAND BOULEVARD 3 GRAND BOULEVARD 4 GRAND BOULEVARD 5 GRAND BOULEVARD 6 GRAND BOULEVARD 7 GRAND BOULEVARD 8 GRAND BOULEVARD 9 GRAND BOULEVARD 9 GRAND BOULEVARD 1 OAKLAND 1 GRAND BOULEVARD 2 GRAND BOULEVARD 2 GRAND BOULEVARD 3 GRAND BOULEVARD 4 GRAND BOULEVARD | Partially Verified - Partially | 3/25/1983 - |
| 17-35-103-013-0000 20-03-219-014-0000 20-03-219-014-0000 17-27-201-006-0000 20-03-219-014-0000 17-35-101-075-0000 20-03-219-013-0000 20-03-219-025-0000 17-34-410-008-0000 20-03-219-025-0000 17-34-410-008-0000 20-03-40-041-0000 20-10-21-032-0000 20-10-21-032-0000 20-10-21-033-0000 20-10-21-033-0000 20-10-21-033-0000 20-10-21-033-0000 20-10-21-033-0000 20-10-21-008-0000 20-10-205-021-0000 17-34-410-017-0000 20-03-31-01-007-0000 20-03-31-01-007-0000 20-03-31-01-007-0000 20-03-31-01-007-0000 20-03-21-011-0000 20-03-21-011-0000 20-03-21-011-0000 20-03-21-011-0000 20-03-21-011-0000 20-03-21-011-0000 20-03-21-011-0000 20-03-21-011-0000 20-03-21-011-0000 20-03-21-011-0000 20-03-21-011-0000 20-03-21-011-0000 20-03-21-011-0000 20-03-21-011-0000 20-03-21-011-0000 20-03-21-011-0000 20-03-21-011-0000 20-03-21-011-0000 20-03-21-011-0000 20-03-21-011-0000 20-03-21-011-0000 20-03-21-011-0000 20-03-21-011-0000 20-03-21-011-0000 20-03-21-011-0000 20-03-21-011-0000 20-03-21-011-0000 20-03-21-011-0000 20-03-21-011-0000 20-03-21-011-0000 20-03-21-011-0000 20-03-21-011-0000 20-03-21-011-0000 | 868 E OAKWOOD BLVD 664 E 46TH ST 3923 S VINCENNES AVE 709 E BOWEN AVE 2301 S DR MARTIN LUTHER KING JR DR 4141 S DREXEL BLVD 3800 S LAKE PARK AVE 4644 S EVANS AVE 706 E 42ND ST 3615 S ELLIS AVE 638 E 44TH ST 3613 S ELLIS AVE 2930 S ELLIS AVE 4823 S EVANS AVE 4153 S VINCENNES AVE 4850 S ST LAWRENCE AVE 4811 S LANGLEY AVE 4720 S EVANS AVE 4720 S EVANS AVE 4314 S EVANS AVE 4721 S EVANS AVE 4722 S ELLIS AVE 4723 S EVANS AVE 4724 S EVANS AVE 4725 E EVANS AVE 4726 S EVANS AVE 4727 S EVANS AVE 4731 S LLIS AVE 4731 S LANGLEY AVE 4731 S LANGLEY AVE 4731 S LANGLEY AVE 4732 S CHAMPLAIN AVE 4733 S CHAMPLAIN AVE 4736 S FORRESTYILLE AVE 4736 S LANGLEY AVE 4736 S LANGLEY AVE 4736 S LANGLEY AVE 4737 S LANGLEY AVE 4738 S LANGLEY AVE | Owned by City | - RM-5 - RT-4 - PD 33 - RM-5 - RM-5 - RM-5 - RM-5 - RM-5 - RT-4 - RM-5 - RT-4 - RM-5 - PO 13 - RM-5 - RT-4 - RM-5 | 4 GRAND BOULEVARD 4 GRAND BOULEVARD 4 GRAND BOULEVARD 4 GRAND BOULEVARD 4 OAKLAND 4 OAKLAND 4 GRAND BOULEVARD 4 GRAND BOULEVARD 4 GRAND BOULEVARD 4 GRAND BOULEVARD 4 OAKLAND 3 DOUGLAS 5 GRAND BOULEVARD 4 GRAND BOULEVARD 4 GRAND BOULEVARD 6 GRAND BOULEVARD 7 GRAND BOULEVARD 7 GRAND BOULEVARD 8 GRAND BOULEVARD 9 GRAND BOULEVARD 9 GRAND BOULEVARD 1 OAKLAND 1 GRAND BOULEVARD 1 GRAND BOULEVARD 1 OAKLAND 1 GRAND BOULEVARD 2 GRAND BOULEVARD 2 GRAND BOULEVARD 3 GRAND BOULEVARD 4 GRAND BOULEVARD 4 GRAND BOULEVARD 5 GRAND BOULEVARD 5 GRAND BOULEVARD 6 GRAND BOULEVARD 7 GRAND BOULEVARD 7 GRAND BOULEVARD 8 GRAND BOULEVARD 9 GRAND BOULEVARD | Partially Verified - Partially | 3/25/1983 - |

| 20-03-419-051-0000 | 4542 S EVANS AVE | Owned by City - | RT-4 | 4 GRAND BOULEVARD | Partially Verified | - | - |
|--------------------------------------------------------------------------------------------------------------------------------------------------------------------------------------------------------------------------------------------------------------------------------------------------------------------------------------------------------------------------------------------------------------------------------------------------------------------------------------------------------------------------------------------------------------------------------------------------------------------------------------------------------------------------------------------------------------------------------------------------------------------------------------------------------------------------------------------------------------------------------------------------------------------------------------------------------------------------------------------------------------------------------------------------------------------------------------------------------------------------------------------------------------------------------------------------------------------------------------------------------------------------------------------------------------------------------------------------------------------------------------------------------------------------------------------------------------------------------------------------------------------------------------------------------------------------------------------------------------------------------------------------------------------------------------------------------------------------------------------------------------------------------------------------------------------------------------------------------------------------------------------------------------------------------------------------------------------------------------------------------------------------------------------------------------------------------------------------------------------------------|--------------------------------------------------------------------------------------------------------------------------------------------------------------------------------------------------------------------------------------------------------------------------------------------------------------------------------------------------------------------------------------------------------------------------------------------------------------------------------------------------------------------------------------------------------------------------------------------------------------------------------------------------------------------------------------------------------------------------------------------------------------------------------------------------------------------------------------------------------------------------------------------------------------------------------------------------------------------------------------------------------------------------------------------------------------------------------------------------------------------------------------------------------------------------------------------------------------------------------------------------------------------------------------------------------------------------------------------------------------------------------------------------------------------------------------------------------------------------------------------------------------------------------------------------------------------------------------------------------------------------------------------------------------------------------------------------------------------------------------------------------------------------------------------------------------------------------------------------------------------------------------------------------------------------------------------------------------------------------------------------------------------------------------------------------------------------------------------------------------------------------|-----------------------------------------------------------------------------------------------------------------------------------------------------------------------------------------------------------------------------------------------------------------------------------------------------------------------------------------------------------------------------------------------------------------------------------------------------------------------------------------------------------------------------------------------------------------------------------------------------------------------------------------------------------------------------------------------------------------------------------------------------------------------------------------------------------------------------------------------------------------------------------------------------------------------------------------------------------------------------------------------------------------------------------------------------------------------------------------------------------------------------------------------------------------------------------------------------------------------------------------------------------------------------------------------------------------------------------------|-----------------------------------------------------------------------------------------------------------------------------------------------------------------------------------------------------------------------------------------------------------------------------------------------------------------------------------------------------------------------|--------------------------------------------------------------------------------------------------------------------------------------------------------------------------------------------------------------------------------------------------------------------------------------------------------------------------------------------------------------------------------------------------------------------------------------------------------------------------------------------------------------------------------------------------------------------------------------------------------------------------------------------------------------------------------------------------------------------------------------------------------------------------------------------------------------------------------------------------------------------------------------------------------------------------------------------------------------------------------------------------------------------------------------------------------------------------------------------------------------------------------------------------------------------------------------------------------------------------------------------------------------------------------------------------------------------------------------------------------------------------------------------------------------------------------------------------------------------------------------------------------------------------------------------------------------------------------------------------------------------------------------------------------------------------------------------------------------------------------------------------------------------------------------------------------------------------------------------------------------------------------------------------------------------------------------------------------------------------------------------------------------------------------------------------------------------------------------------------------------------------------|--------------------------------------------------------------------------------------------------------------------------------------------------------------------------------------------------------------------------------------------------------------------------------------------------------------------------------------------------------------------------------------------------------------------------------------------------------------------------------------------------------------------------------------------------------------------------------------------------------------------------------------------------------------------------------------------------------------------------------------------------------------------------------------------------------------------------------------------------------------------------------------------------------------------------------------------------------------------------------------------------------------------------------------------|----------------------------|-------------------------------------------------------------------------------------------------------------------------------------------------------------------------------------------------------------|
| 20-03-425-024-0000 20-03-405-012-0000 | 4636 S CHAMPLAIN AVE 4333 S LANGLEY AVE | Owned by City - Owned by City - | RT-4 RT-4 | 4 GRAND BOULEVARD 4 GRAND BOULEVARD | Partially Verified Partially Verified | - | - |
| 20-03-427-004-0000 | 4611 S LANGLEY AVE | Owned by City - | RT-4 | 4 GRAND BOULEVARD | Partially Verified | - | - |
| 20-23-224-005-0000 | 1363 E MARQUETTE RD | Owned by City - | RT-4 | 5 WOODLAWN | Unverified | _ | _ |
| 20-23-412-023-0000 | 6947 S DORCHESTER AVE | Owned by City - | RT-4 | 5 SOUTH SHORE | Unverified | - | - |
| 20-23-217-020-0000 | 1536 E 65TH ST | Owned by City - | PD 894 | 5 WOODLAWN | Partially Verified | 11/21/1892 | - |
| 20-23-204-005-0000 | 6407 S BLACKSTONE AVE | Owned by City - | PD 894 | 5 WOODLAWN | Verified | | 10/22/1979 - |
| 20-23-226-003-0000 | 1513 E MARQUETTE RD | Owned by City - | RM-5 | 5 WOODLAWN | Verified | | 12/17/1996 - |
| 20-23-226-019-0000 | 1521 E 66TH PL | Owned by City - | RM-5 | 5 WOODLAWN | Verified | | 3/2/1977 - |
| 20-23-204-008-0000 | 6413 S BLACKSTONE AVE | Owned by City - | PD 894 | 5 WOODLAWN | Verified | | 8/14/1978 - |
| 20-23-220-021-0000 | 1430 E MARQUETTE RD | Owned by City - | RM-5 | 5 WOODLAWN | Unverified | - | - |
| 20-23-412-021-0000 | 6943 S DORCHESTER AVE | Owned by City - | RT-4 | 5 SOUTH SHORE | Unverified | - | - |
| 20-24-424-022-0000 | 7038 S PAXTON AVE | Owned by City - | RM-5 | 5 SOUTH SHORE | Unverified | - | - |
| 20-23-407-001-0000 | 6801 S DANTE AVE | Owned by City - | RT-4 | 5 SOUTH SHORE | Unverified | - | - |
| 20-24-428-006-0000 | 2216 E 71ST ST | Owned by City - | B1-3 | 5 SOUTH SHORE | Unverified | - | - |
| 20-23-225-005-0000 | 1421 E MARQUETTE RD | Owned by City - | RM-5 | 5 WOODLAWN | Unverified | - | - |
| 20-23-226-022-0000 | 1527 E 66TH PL | Owned by City - | RM-5 | 5 WOODLAWN | Unverified | - | - |
| 20-26-120-026-0000 | 7339 S SOUTH CHICAGO AVE | Owned by City - | B3-2 | 5 GREATER GRAND CROSSING | Unverified | - | - |
| 20-23-125-010-0000 20-23-415-007-0000 | 6651 S GREENWOOD AVE 1510 E 69TH PL | Owned by City - Owned by City - | RM-5 RT-4 | 5 WOODLAWN 5 SOUTH SHORE | Unverified Unverified | - | - |
| 20-23-417-008-0000 | 1469 E 69TH PL | Owned by City - | RT-4 | 5 SOUTH SHORE | Unverified | - | - |
| 20-23-418-004-0000 | 1515 E 69TH PL | Owned by City - | RT-4 | 5 SOUTH SHORE | Unverified | - | |
| 20-23-423-034-0000 | 7046 S HARPER AVE | Owned by City - | RT-4 | 5 SOUTH SHORE | Unverified | - | _ |
| 20-24-316-062-0000 | 6941 S STONY ISLAND AVE | Owned by City - | C1-2 | 5 SOUTH SHORE | Verified | | 3/30/2001 - |
| 20-26-412-010-0000 | 7653 S SOUTH CHICAGO AVE | Owned by City - | C1-2 | 5 SOUTH SHORE | Verified | | 3/16/1995 - |
| 20-23-405-012-0000 | 1500 E 68TH ST | Owned by City - | RM-5 | 5 SOUTH SHORE | Verified | | 6/24/1997 - |
| 20-23-116-014-0000 | 6506 S GREENWOOD AVE | Owned by City - | RT-4 | 5 WOODLAWN | Unverified | - | - |
| 20-23-412-026-0000 | 6955 S DORCHESTER AVE | Owned by City - | RT-4 | 5 SOUTH SHORE | Unverified | - | - |
| 20-23-412-022-0000 | 6945 S DORCHESTER AVE | Owned by City - | RT-4 | 5 SOUTH SHORE | Unverified | - | - |
| 20-23-412-024-0000 | 6951 S DORCHESTER AVE | Owned by City - | RT-4 | 5 SOUTH SHORE | Unverified | - | - |
| 20-24-324-026-0000 | 1656 E 71ST ST | Owned by City - | C2-2 | 5 SOUTH SHORE | Unverified | - | - |
| 20-23-225-010-0000 | 1400 E 66TH PL | Owned by City - | RM-5 | 5 WOODLAWN | Unverified | - | - |
| 20-11-419-041-0000 | 5330 S LAKE PARK AVE | Owned by City - | B3-3 | 5 HYDE PARK | Unverified | - | - |
| 20-23-416-026-0000 | 1426 E 70TH ST | Owned by City - | RT-4 | 5 SOUTH SHORE | Unverified | - | - |
| 20-23-420-016-0000 | 7053 S KIMBARK AVE | Owned by City - | RS-3 | 5 GREATER GRAND CROSSING | Unverified | - | - |
| 20-23-421-007-0000 | 7016 S DORCHESTER AVE | Owned by City - | RT-4 | 5 SOUTH SHORE | Unverified | - | - |
| 20-23-424-006-0000 | 7015 S HARPER AVE | Owned by City - | RT-4 | 5 SOUTH SHORE | Unverified | - | - |
| 20-26-102-028-0000 | 7122 S ELLIS AVE | Owned by City - | RS-3 | 5 GREATER GRAND CROSSING | Unverified | - | 40/25/4006 |
| 20-23-219-015-0000 20-24-423-018-0000 | 1510 E 65TH PL | Owned by City - | RM-5 RM-5 | 5 WOODLAWN | Verified | | 10/25/1996 - |
| 20-24-423-018-0000 | 7021 S MERRILL AVE 1341 E 75TH ST | Owned by City - Owned by City - | B3-2 | 5 SOUTH SHORE | Verified Partially Verified | | 1/29/1982 - 9/2/1970 - |
| 20-23-408-020-0000 | 6840 S STONY ISLAND AVE | | B3-2 B3-3 | 5 SOUTH SHORE 5 SOUTH SHORE | Verified | | 9/1/2009 - |
| 20-23-401-015-0000 | 6746 S DORCHESTER AVE | Owned by City - Owned by City - | RT-4 | 5 SOUTH SHORE | Unverified | _ | 3/1/2003 - |
| 20-23-401-013-0000 | 6846 S STONY ISLAND AVE | Owned by City - | B3-3 | 5 SOUTH SHORE | Unverified | _ | _ |
| 20-23-414-002-0000 | 1447 E 69TH ST | Owned by City - | RT-4 | 5 SOUTH SHORE | Unverified | - | _ |
| 20-23-124-016-0000 | 6616 S GREENWOOD AVE | Owned by City - | RM-5 | 5 WOODLAWN | Unverified | _ | _ |
| 20-23-217-022-0000 | 6406 S STONY ISLAND AVE | Owned by City - | B3-5 | 5 WOODLAWN | Verified | | 7/29/1999 - |
| 20-23-412-017-0000 | 6927 S DORCHESTER AVE | Owned by City - | RT-4 | 5 SOUTH SHORE | Unverified | - | - |
| | | | | | | | 0/4/2000 |
| 20-23-408-019-0000 | 6830 S STONY ISLAND AVE | Owned by City - | B3-3 | 5 SOUTH SHORE | Verified | | 9/1/2009 - |
| 20-23-408-019-0000 20-15-104-008-0000 | 6830 S STONY ISLAND AVE 5500 S UNIVERSITY AVE | Owned by City - Owned by City - | B3-3 PD 43 | 5 SOUTH SHORE 5 HYDE PARK | Verified Verified | | 9/25/1996 - |
| | | | | | | | |
| 20-15-104-008-0000 | 5500 S UNIVERSITY AVE | Owned by City - | PD 43 | 5 HYDE PARK | Verified | | 9/25/1996 - |
| 20-15-104-008-0000 20-23-413-014-0000 | 5500 S UNIVERSITY AVE 1429 E 69TH ST | Owned by City - Owned by City - | PD 43 RT-4 | 5 HYDE PARK 5 SOUTH SHORE | Verified Verified | - | 9/25/1996 - 4/17/1985 - |
| 20-15-104-008-0000 20-23-413-014-0000 20-23-226-021-0000 | 5500 S UNIVERSITY AVE 1429 E 69TH ST 1525 E 66TH PL | Owned by City - Owned by City - Owned by City - | PD 43 RT-4 RM-5 | 5 HYDE PARK 5 SOUTH SHORE 5 WOODLAWN | Verified Verified Partially Verified | - | 9/25/1996 - 4/17/1985 - |
| 20-15-104-008-0000 20-23-413-014-0000 20-23-226-021-0000 20-23-220-018-0000 20-26-102-039-0000 20-26-102-040-0000 | 5500 S UNIVERSITY AVE 1429 E 69TH ST 1525 E 66TH PL 1420 E MARQUETTE RD 7152 S ELLIS AVE 7154 S ELLIS AVE | Owned by City - | PD 43 RT-4 RM-5 RM-5 RS-3 RS-3 | 5 HYDE PARK 5 SOUTH SHORE 5 WOODLAWN 5 WOODLAWN 5 GREATER GRAND CROSSING 5 GREATER GRAND CROSSING | Verified Verified Partially Verified Unverified Unverified Unverified | - - - | 9/25/1996 - 4/17/1985 - |
| 20-15-104-008-0000 20-23-413-014-0000 20-23-226-021-0000 20-23-220-018-0000 20-26-102-039-0000 20-26-102-040-0000 20-23-414-003-0000 | 5500 S UNIVERSITY AVE 1429 E 69TH 5T 1525 E 66TH PL 1420 E MARQUETTE RD 7152 S ELLIS AVE 7154 S ELLIS AVE 1449 E 69TH ST | Owned by City - | PD 43 RT-4 RM-5 RM-5 RS-3 RS-3 RT-4 | 5 HYDE PARK 5 SOUTH SHORE 5 WOODLAWN 5 WOODLAWN 6 GREATER GRAND CROSSING 6 GREATER GRAND CROSSING 5 SOUTH SHORE | Verified Verified Partially Verified Unverified Unverified Unverified Unverified Unverified | - - - - | 9/25/1996 - 4/17/1985 - |
| 20-15-104-008-0000 20-23-413-014-0000 20-23-226-021-0000 20-26-102-039-0000 20-26-102-040-0000 20-23-414-003-0000 20-23-227-003-0000 | 5500 S UNIVERSITY AVE 1429 E 69TH ST 1525 E 66TH PL 1420 E MARQUETTE RD 7152 S ELLIS AVE 7154 S ELLIS AVE 1449 E 69TH ST 1408 E 66TH PL | Owned by City - | PD 43 RT-4 RM-5 RM-5 RS-3 RS-3 RT-4 RM-5 | 5 HYDE PARK 5 SOUTH SHORE 5 WOODLAWN 5 WOODLAWN 5 GREATER GRAND CROSSING 5 GREATER GRAND CROSSING 5 SOUTH SHORE 5 WOODLAWN | Verified Verified Partially Verified Unverified Unverified Unverified Unverified Unverified | - - - - | 9/25/1996 - 4/17/1985 - |
| 20-15-104-008-0000 20-23-413-0114-0000 20-23-226-021-0000 20-23-220-018-0000 20-26-102-039-0000 20-26-102-040-0000 20-23-414-003-0000 20-23-227-003-0000 20-26-401-019-0000 | 5500 S UNIVERSITY AVE 1429 E 69TH ST 1525 E 66TH PL 1420 E MARQUETTE RD 7152 S ELLIS AVE 7154 S ELLIS AVE 1449 E 69TH ST 1408 E 66TH PL 1310 E 76TH ST | Owned by City - | PD 43 RT-4 RM-5 RM-5 RS-3 RS-3 RT-4 RM-5 PD 984 | 5 HYDE PARK 5 SOUTH SHORE 5 WOODLAWN 5 WOODLAWN 5 GREATER GRAND CROSSING 5 GREATER GRAND CROSSING 5 SOUTH SHORE 5 WOODLAWN 5 SOUTH SHORE | Verified Verified Partially Verified Unverified Unverified Unverified Unverified Unverified Unverified Unverified | - - - - - | 9/25/1996 - 4/17/1985 - |
| 20-15-104-008-0000 20-23-413-014-0000 20-23-226-021-0000 20-23-220-018-0000 20-26-102-039-0000 20-26-102-040-0000 20-23-414-003-0000 20-23-227-003-0000 20-26-401-019-0000 20-26-401-019-0000 20-26-401-019-0000 | 5500 S UNIVERSITY AVE 1429 E 697H ST 1525 E 667H PL 1420 E MARQUETTE RD 7152 S ELLIS AVE 7154 S ELLIS AVE 1449 E 697H ST 1408 E 667H PL 1310 E 767H ST 1338 E 757H ST | Owned by City - | PD 43 RT-4 RM-5 RM-5 RS-3 RS-3 RT-4 RM-5 PD 984 B3-2 | 5 HYDE PARK 5 SOUTH SHORE 5 WOODLAWN 5 WOODLAWN 5 GREATER GRAND CROSSING 5 GREATER GRAND CROSSING 5 SOUTH SHORE 5 WOODLAWN 5 SOUTH SHORE 5 SOUTH SHORE | Verified Verified Partially Verified Unverified Unverified Unverified Unverified Unverified Unverified Unverified Unverified Unverified | - - - - - - | 9/25/1996 - 4/17/1985 - |
| 20-15-104-008-0000 20-23-413-014-0000 20-23-226-021-0000 20-23-220-018-0000 20-26-102-039-0000 20-26-102-040-0000 20-23-421-003-0000 20-23-227-003-0000 20-26-401-019-0000 20-26-402-008-0000 20-26-421-002-0000 | 5500 S UNIVERSITY AVE 1429 E 69TH ST 1525 E 66TH PL 1420 E MARQUETTE RD 7152 S ELLIS AVE 7154 S ELLIS AVE 1449 E 69TH ST 1408 E 66TH PL 1310 E 76TH ST 1333 E 75TH ST | Owned by City - | PD 43 RT-4 RM-5 RM-5 RS-3 RS-3 RT-4 RM-5 PD 984 B3-2 RS-3 | 5 HYDE PARK 5 SOUTH SHORE 5 WOODLAWN 5 WOODLAWN 5 GREATER GRAND CROSSING 5 GREATER GRAND CROSSING 5 SOUTH SHORE 5 WOODLAWN 5 SOUTH SHORE 5 SOUTH SHORE 5 SOUTH SHORE 5 SOUTH SHORE | Verified Verified Partially Verified Unverified | - - - - - - | 9/25/1996 - 4/17/1985 - |
| 20-15-104-008-0000 20-23-413-0114-0000 20-23-226-021-0000 20-23-220-018-0000 20-26-102-039-0000 20-23-414-003-0000 20-23-227-003-0000 20-26-401-019-0000 20-26-402-008-0000 20-26-402-008-0000 20-26-421-002-0000 20-26-221-0017-0000 | 5500 S UNIVERSITY AVE 1429 E 69TH ST 1525 E 66TH PL 1420 E MARQUETTE RD 7152 S ELLIS AVE 1543 E ELLIS AVE 1449 E 69TH ST 1408 E 66TH PL 1330 E 76TH ST 1353 E 75TH ST 1439 E 77TH ST 1431 E MARQUETTE RD | Owned by City - | PD 43 RT-4 RM-5 RM-5 RS-3 RS-3 RT-4 RM-5 PD 984 B3-2 RS-3 RM-5 | 5 HYDE PARK 5 SOUTH SHORE 5 WOODLAWN 5 WOODLAWN 5 GREATER GRAND CROSSING 5 SOUTH SHORE 5 WOODLAWN 5 SOUTH SHORE 5 WOODLAWN | Verified Verified Partially Verified Unverified | | 9/25/1996 - 4/17/1985 - |
| 20-15-104-008-0000 20-23-413-014-0000 20-23-226-021-0000 20-23-220-018-0000 20-26-102-039-0000 20-23-414-003-0000 20-23-227-003-0000 20-23-227-003-0000 20-26-401-019-0000 20-26-401-019-0000 20-26-401-019-0000 20-26-421-002-0000 20-23-217-016-0000 20-23-117-016-0000 | 5500 S UNIVERSITY AVE 1429 E 697H ST 1525 E 667H PL 1420 E MARQUETTE RD 7152 S ELLIS AVE 7154 S ELLIS AVE 1449 E 697H ST 1408 E 667H PL 1310 E 767H ST 1353 E 757H ST 1439 E 777H ST 1414 E MARQUETTE RD 6541 S GREENWOOD AVE | Owned by City | PD 43 RT-4 RM-5 RM-5 RS-3 RS-3 RT-4 RM-5 PD 984 B3-2 RS-3 RM-5 RT-4 | 5 HYDE PARK 5 SOUTH SHORE 5 WOODLAWN 5 WOODLAWN 5 GREATER GRAND CROSSING 5 GREATER GRAND CROSSING 5 SOUTH SHORE 5 WOODLAWN 5 SOUTH SHORE 5 SOUTH SHORE 5 WOODLAWN 5 WOODLAWN 5 WOODLAWN | Verified Verified Partially Verified Unverified | | 9/25/1996 - 4/17/1985 - |
| 20-15-104-008-0000 20-23-413-014-0000 20-23-226-021-0000 20-23-220-018-0000 20-26-102-039-0000 20-26-102-040-0000 20-23-414-003-0000 20-23-227-003-0000 20-26-401-019-0000 20-26-401-019-0000 20-26-421-002-0000 20-23-227-01 | 5500 S UNIVERSITY AVE 1429 E 697H ST 1525 E 667H PL 1420 E MARQUETTE RD 7152 S ELLIS AVE 7154 S ELLIS AVE 1449 E 697H ST 1408 E 667H PL 1310 E 767H ST 1439 E 777H ST 1414 E MARQUETTE RD 6541 S GREENWOOD AVE 1419 E 667H PL | Owned by City | PD 43 RT-4 RM-5 RM-5 RS-3 RS-3 RT-4 RM-5 PD 984 B3-2 RS-3 RM-5 RM-5 | 5 HYDE PARK 5 SOUTH SHORE 5 WOODLAWN 5 WOODLAWN 5 GREATER GRAND CROSSING 5 GREATER GRAND CROSSING 5 SOUTH SHORE 5 WOODLAWN 5 SOUTH SHORE 5 WOODLAWN 5 WOODLAWN 5 WOODLAWN | Verified Verified Partially Verified Unverified | | 9/25/1996 - 4/17/1985 - |
| 20-15-104-008-0000 20-23-413-0114-0000 20-23-226-021-0000 20-23-220-018-0000 20-26-102-039-0000 20-23-414-003-0000 20-23-227-003-0000 20-23-227-003-0000 20-26-401-019-0000 20-26-401-019-0000 20-26-421-002-0000 20-23-220-017-0000 20-23-220-017-0000 20-23-227-034-0000 20-23-227-034-0000 20-26-421-005-0000 | 5500 S UNIVERSITY AVE 1429 E 697TH ST 1525 E 667TH PL 1420 E MARQUETTE RD 7154 S ELLIS AVE 7154 S ELLIS AVE 1449 E 697TH ST 1408 E 667TH PL 1330 E 757TH ST 1439 E 77TH ST 1414 E MARQUETTE RD 6541 S GREENWOOD AVE 1419 E 667TH PL 7700 S BLACKSTONE AVE | Owned by City | PD 43 RT-4 RM-5 RM-5 RS-3 RS-3 RT-4 RM-5 PD 984 B3-2 RS-3 RM-5 RT-4 | 5 HYDE PARK 5 SOUTH SHORE 5 WOODLAWN 5 WOODLAWN 5 GREATER GRAND CROSSING 5 SOUTH SHORE 5 WOODLAWN 5 SOUTH SHORE 5 WOODLAWN 5 WOODLAWN 5 WOODLAWN 5 WOODLAWN 5 WOODLAWN 5 SOUTH SHORE | Verified Verified Partially Verified Unverified | | 9/25/1996 - 4/17/1985 - |
| 20-15-104-008-0000 20-23-413-014-0000 20-23-240-021-0000 20-23-220-018-0000 20-26-102-040-0000 20-23-414-003-0000 20-23-414-003-0000 20-23-414-003-0000 20-26-401-019-0000 20-26-401-019-0000 20-26-421-002-0000 20-23-227-034-0000 20-23-227-034-0000 20-26-421-105-0000 20-26-421-105-0000 | 5500 S UNIVERSITY AVE 1429 E 697H ST 1525 E 667H PL 1420 E MARQUETTE RD 7152 S ELLIS AVE 7154 S ELLIS AVE 1449 E 697H ST 1408 E 667H PL 1310 E 767H ST 1439 E 777H ST 1439 E 777H ST 14314 E MARQUETTE RD 6541 S GREENWOOD AVE 1419 E 667H PL 7700 S BLACKSTONE AVE 2212 E 71ST ST | Owned by City | PD 43 RT-4 RM-5 RM-5 RS-3 RS-3 RT-4 RM-5 PD 984 B3-2 RS-3 RM-5 RT-4 RM-5 RT-4 RM-5 | 5 HYDE PARK 5 SOUTH SHORE 5 WOODLAWN 5 WOODLAWN 5 GREATER GRAND CROSSING 5 GREATER GRAND CROSSING 5 SOUTH SHORE 5 WOODLAWN 5 SOUTH SHORE 5 SOUTH SHORE 5 WOODLAWN 5 WOODLAWN 5 WOODLAWN 5 WOODLAWN 5 WOODLAWN 5 SOUTH SHORE | Verified Verified Partially Verified Unverified | | 9/25/1996 - 4/17/1985 - |
| 20-15-104-008-0000 20-23-413-0114-0000 20-23-226-021-0000 20-23-220-018-0000 20-26-102-039-0000 20-23-414-003-0000 20-23-227-003-0000 20-23-227-003-0000 20-26-401-019-0000 20-26-401-019-0000 20-26-421-002-0000 20-23-220-017-0000 20-23-220-017-0000 20-23-227-034-0000 20-23-227-034-0000 20-26-421-005-0000 | 5500 S UNIVERSITY AVE 1429 E 697TH ST 1525 E 667TH PL 1420 E MARQUETTE RD 7154 S ELLIS AVE 7154 S ELLIS AVE 1449 E 697TH ST 1408 E 667TH PL 1330 E 757TH ST 1439 E 77TH ST 1414 E MARQUETTE RD 6541 S GREENWOOD AVE 1419 E 667TH PL 7700 S BLACKSTONE AVE | Owned by City - | PD 43 RT-4 RM-5 RM-5 RS-3 RS-3 RT-4 RM-5 PD 984 B3-2 RS-3 RM-5 RT-4 | 5 HYDE PARK 5 SOUTH SHORE 5 WOODLAWN 5 WOODLAWN 5 GREATER GRAND CROSSING 5 SOUTH SHORE 5 WOODLAWN 5 SOUTH SHORE 5 WOODLAWN 5 WOODLAWN 5 WOODLAWN 5 WOODLAWN 5 WOODLAWN 5 SOUTH SHORE | Verified Verified Partially Verified Unverified | | 9/25/1996 - 4/17/1985 - 6/6/1972 |
| 20-15-104-008-0000 20-23-413-014-0000 20-23-226-021-0000 20-23-220-018-0000 20-26-102-040-0000 20-26-102-040-0000 20-23-421-003-0000 20-26-401-019-0000 20-26-401-019-0000 20-26-421-002-0000 20-23-227-034-0000 20-23-227-034-0000 20-23-227-034-0000 20-23-227-034-0000 20-23-225-006-0000 | 5500 S UNIVERSITY AVE 1429 E 697H ST 1525 E 667H PL 1420 E MARQUETTE RD 7154 S ELLIS AVE 1449 E 697H ST 1408 E 667H PL 1310 E 767H ST 1439 E 777H ST 1434 E MARQUETTE RD 6541 S GREENWOOD AVE 1419 E 667H PL 7700 S BLACKSTONE AVE 2212 E 71ST ST 1425 E MARQUETTE RD | Owned by City - | PD 43 RT-4 RM-5 RM-5 RS-3 RS-3 RT-4 RM-5 PD 984 B3-2 RS-3 RM-5 RM-5 RS-3 RM-5 RS-3 | 5 HYDE PARK 5 SOUTH SHORE 5 WOODLAWN 5 WOODLAWN 5 GREATER GRAND CROSSING 5 GREATER GRAND CROSSING 5 SOUTH SHORE 5 WOODLAWN 5 SOUTH SHORE 5 SOUTH SHORE 5 WOODLAWN 5 WOODLAWN 5 WOODLAWN 5 WOODLAWN 5 SOUTH SHORE 5 SOUTH SHORE 5 WOODLAWN 5 WOODLAWN 5 SOUTH SHORE 5 SOUTH SHORE 5 SOUTH SHORE | Verified Verified Partially Verified Unverified | | 9/25/1996 - 4/17/1985 - |
| 20-15-104-008-0000 20-23-413-0114-0000 20-23-226-021-0000 20-23-220-018-0000 20-26-102-039-0000 20-26-102-039-0000 20-23-214-4003-0000 20-23-227-003-0000 20-26-401-019-0000 20-26-401-019-0000 20-26-421-002-0000 20-23-220-017-0000 20-23-220-017-0000 20-23-220-017-0000 20-23-220-017-0000 20-23-225-006-0000 20-23-225-006-0000 20-23-225-006-0000 20-23-225-006-0000 | 5500 S UNIVERSITY AVE 1429 E 697H ST 1525 E 667H PL 1420 E MARQUETTE RD 7152 S ELLIS AVE 7154 S ELLIS AVE 1449 E 697H ST 1408 E 667H PL 1310 E 767H ST 1353 E 757H ST 1439 E 757H ST 1431 E 767H ST 1431 E 767H ST 1431 E 667H PL 7700 S BLACKSTONE AVE 2212 E 715T ST 1425 E MARQUETTE RD 1425 E MARQUETTE RD | Owned by City | PD 43 RT-4 RM-5 RM-5 RM-5 RS-3 RT-4 RM-5 PD 984 B3-2 RS-3 RM-5 RT-4 RM-5 RT-4 RM-5 RT-4 | 5 HYDE PARK 5 SOUTH SHORE 5 WOODLAWN 5 WOODLAWN 5 GREATER GRAND CROSSING 5 SOUTH SHORE 5 WOODLAWN 5 SOUTH SHORE 5 WOODLAWN 5 WOODLAWN 5 WOODLAWN 5 WOODLAWN 5 SOUTH SHORE 5 WOODLAWN 5 SOUTH SHORE 5 WOODLAWN 5 SOUTH SHORE 5 WOODLAWN 5 SOUTH SHORE | Verified Verified Partially Verified Unverified Partially Verified | | 9/25/1996 - 4/17/1985 - 6/6/1972 |
| 20-15-104-008-0000 20-23-413-0114-0000 20-23-226-021-0000 20-23-220-018-0000 20-26-102-039-0000 20-26-102-039-0000 20-23-214-4003-0000 20-23-227-003-0000 20-26-402-008-0000 20-26-402-008-0000 20-26-421-002-0000 20-23-220-017-0000 20-23-220-017-0000 20-23-220-017-0000 20-23-225-006-0000 20-23-225-006-0000 20-23-215-010-0000 20-23-412-018-0000 20-23-412-018-0000 20-23-412-018-0000 20-23-412-018-0000 20-23-412-018-0000 | 5500 S UNIVERSITY AVE 1429 E 697H ST 1525 E 667H PL 1420 E MARQUETTE RD 7152 S ELLIS AVE 7154 S ELLIS AVE 1449 E 697H ST 1408 E 697H ST 1408 E 667H PL 1310 E 767H ST 1338 E 757H ST 1439 E 77TH ST 1439 E 77TH ST 1431 E MARQUETTE RD 6541 S GREENWOOD AVE 1419 E 667H PL 7700 S BLACKSTONE AVE 2212 E 71ST ST 1425 E MARQUETTE RD 1901 E 73RD ST 6939 S DORCHESTER AVE 6933 S DORCHESTER AVE 710S S WOODLAWN AVE | Owned by City | PD 43 RT-4 RM-5 RM-5 RM-5 RS-3 RT-4 RM-5 PD 984 B3-2 RS-3 RM-5 RT-4 RM-5 RT-4 RM-5 RS-3 RT-4 RM-5 RS-3 RT-4 RT-4 RT-4 RT-4 RT-4 RT-4 RT-4 RT-4 | 5 HYDE PARK 5 SOUTH SHORE 5 WOODLAWN 5 WOODLAWN 5 GREATER GRAND CROSSING 5 SOUTH SHORE 5 WOODLAWN 5 SOUTH SHORE 5 SOUTH SHORE 5 SOUTH SHORE 5 SOUTH SHORE 5 WOODLAWN 5 WOODLAWN 5 WOODLAWN 5 WOODLAWN 5 WOODLAWN 5 SOUTH SHORE | Verified Verified Partially Verified Unverified | | 9/25/1996 - 4/17/1985 - 6/6/1972 |
| 20-15-104-008-0000 20-23-413-014-0000 20-23-426-021-0000 20-23-220-018-0000 20-26-102-040-0000 20-23-414-003-0000 20-23-414-003-0000 20-23-414-003-0000 20-26-401-019-0000 20-26-401-019-0000 20-26-401-0000 20-23-227-003-0000 20-23-227-034-0000 20-23-227-034-0000 20-23-225-006-0000 20-23-225-006-0000 20-23-412-018-0000 20-23-412-018-0000 20-23-412-018-0000 20-23-412-018-0000 20-23-412-018-0000 20-23-412-018-0000 20-23-220-033-0000 20-23-220-033-0000 | 5500 S UNIVERSITY AVE 1429 E 697H ST 1525 E 667H PL 1420 E MARQUETTE RD 7152 S ELLIS AVE 7154 S ELLIS AVE 1449 E 697H ST 1408 E 667H PL 1310 E 767H ST 1353 E 757H ST 1439 E 777H ST 1431 E 777H ST 1414 E MARQUETTE RD 6541 S GREENWOOD AVE 1419 E 667H PL 7700 S BLACKSTONE AVE 2212 E 71ST ST 1425 E MARQUETTE RD 6933 S DORCHESTER AVE 6933 S DORCHESTER AVE 6933 S DORCHESTER AVE 1055 S WOODLAWN AVE 1450 E MARQUETTE RD | Owned by City | PD 43 RT-4 RM-5 RM-5 RS-3 RS-3 RT-4 RM-5 PD 984 B3-2 RS-3 RM-5 RT-4 RM-5 RS-3 RM-5 RT-4 RM-7 RM-5 RS-3 RM-5 RT-4 RM-7 RM-7 RM-7 RM-7 RT-4 RT-4 RT-4 RT-4 RT-4 RT-4 RT-4 RT-5 RM-5 RM-5 RM-5 | 5 HYDE PARK 5 SOUTH SHORE 5 WOODLAWN 5 WOODLAWN 5 GREATER GRAND CROSSING 5 GREATER GRAND CROSSING 5 SOUTH SHORE 5 WOODLAWN 5 SOUTH SHORE 5 SOUTH SHORE 5 WOODLAWN 5 WOODLAWN 5 WOODLAWN 5 WOODLAWN 5 SOUTH SHORE 5 GREATER GRAND CROSSING 5 WOODLAWN | Verified Verified Partially Verified Unverified | | 9/25/1996 - 4/17/1985 - 6/6/1972 |
| 20-15-104-008-0000 20-23-413-0114-0000 20-23-126-021-0000 20-23-226-021-0000 20-26-102-039-0000 20-26-102-039-0000 20-23-414-003-0000 20-23-227-003-0000 20-26-401-019-0000 20-26-401-019-0000 20-26-401-019-0000 20-23-210-0000 20-23-117-016-0000 20-23-217-034-0000 20-23-217-034-0000 20-23-217-016-0000 20-23-117-016-0000 20-23-117-016-0000 20-23-117-016-0000 20-23-117-016-0000 20-23-117-016-0000 20-23-117-016-0000 20-23-117-016-0000 20-23-117-016-0000 20-23-117-016-0000 20-23-117-016-0000 20-23-117-016-0000 20-23-117-016-0000 20-23-117-016-0000 20-23-117-016-0000 20-23-117-016-0000 20-23-117-016-0000 20-23-117-016-0000 20-23-117-016-0000 20-23-117-016-0000 | 5500 S UNIVERSITY AVE 1429 E 69TH ST 1525 E 66TH PL 1420 E MARQUETTE RD 7152 S ELUS AVE 7154 S ELUS AVE 1449 E 69TH ST 1408 E 66TH PL 1310 E 76TH ST 1353 E 75TH ST 1414 E MARQUETTE RD 6541 S GREENWOOD AVE 1419 E 66TH PL 7700 S BLACKSTONE AVE 2212 E 71ST ST 1415 E 71ST ST 1416 E 73RD ST 6939 S DORCHESTER AVE 7105 S WOODLAWH AVE 1450 E MARQUETTE RD | Owned by City | PD 43 RT-4 RM-5 RM-5 RM-5 RS-3 RT-4 RM-5 PD 984 B3-2 RS-3 RM-5 RT-4 RM-5 RS-3 B1-3 RM-5 RT-4 RT-4 RT-4 RT-4 RS-3 RM-5 RT-4 | 5 HYDE PARK 5 SOUTH SHORE 5 WOODLAWN 5 WOODLAWN 5 GREATER GRAND CROSSING 5 SOUTH SHORE 5 WOODLAWN 5 SOUTH SHORE 5 SOUTH SHORE 5 SOUTH SHORE 5 WOODLAWN 5 WOODLAWN 5 WOODLAWN 5 SOUTH SHORE 5 SOUTH SHO | Verified Verified Verified Dartially Verified Unverified Verified Partially Verified Verified Partially Verified Partially Verified | | 9/25/1996 - 4/17/1985 - 6/6/1972 |
| 20-15-104-008-0000 20-23-413-0114-0000 20-23-426-021-0000 20-23-220-018-0000 20-26-102-039-0000 20-26-102-039-0000 20-23-414-003-0000 20-23-227-003-0000 20-26-402-008-0000 20-26-402-008-0000 20-26-402-008-0000 20-23-220-017-0000 20-23-220-017-0000 20-23-220-017-0000 20-23-221-010-0000 20-23-221-010-0000 20-23-221-010-0000 20-23-412-018-0000 20-23-412-018-0000 20-23-23-116-013-0000 20-23-116-013-0000 20-23-116-013-0000 20-23-116-013-0000 20-23-116-013-0000 | 5500 S UNIVERSITY AVE 1429 E 697TH ST 1525 E 667TH PL 1420 E MARQUETTE RD 7152 S ELLIS AVE 7154 S ELLIS AVE 1449 E 697TH ST 1408 E 667TH PL 1310 E 767TH ST 1338 E 757TH ST 1439 E 77TH ST 1439 E 77TH ST 1439 E 77TH ST 1439 E 667TH PL 7700 S BLACKSTONE AVE 2212 E 71ST ST 1425 E MARQUETTE RD 1916 E 73RD ST 1939 S DORCHESTER AVE 1933 S DORCHESTER AVE 7105 S WOODLAWN AVE 1450 E MARQUETTE RD 1504 S GREENWOOD AVE | Owned by City | PD 43 RT-4 RM-5 RM-5 RM-5 RS-3 RT-4 RM-5 PD 984 B3-2 RS-3 RM-5 RT-4 RM-5 RT-4 RM-5 RS-3 B1-3 RM-5 RT-4 RT-4 RT-4 RT-4 RT-4 RT-4 RT-4 RT-4 | 5 HYDE PARK 5 SOUTH SHORE 5 WOODLAWN 5 WOODLAWN 5 GREATER GRAND CROSSING 5 SOUTH SHORE 5 WOODLAWN 5 SOUTH SHORE 5 SOUTH SHORE 5 SOUTH SHORE 5 SOUTH SHORE 5 WOODLAWN 5 WOODLAWN 5 WOODLAWN 5 WOODLAWN 5 WOODLAWN 5 SOUTH SHORE 5 WOODLAWN 5 WOODLAWN 5 WOODLAWN | Verified Verified Partially Verified Unverified Partially Verified Partially Verified Partially Verified Partially Verified Partially Verified Partially Verified | | 9/25/1996 - 4/17/1985 - 6/6/1972 |
| 20-15-104-008-0000 20-23-413-014-0000 20-23-240-021-0000 20-23-220-018-0000 20-26-102-039-0000 20-26-102-040-0000 20-23-414-003-0000 20-23-414-003-0000 20-26-401-019-0000 20-26-401-019-0000 20-26-401-0000 20-23-117-016-0000 20-23-127-034-0000 20-23-227-034-0000 20-23-225-006-0000 20-23-225-006-0000 20-23-412-018-0000 20-23-412-018-0000 20-23-412-018-0000 20-23-411-018-0000 20-23-411-018-0000 20-23-211-018-0000 20-23-211-018-0000 20-23-211-018-0000 20-23-211-018-0000 20-23-211-018-0000 20-23-211-018-0000 20-23-116-013-0000 20-23-112-006-0000 20-23-112-006-0000 20-23-122-006-0000 20-23-122-006-0000 | 5500 S UNIVERSITY AVE 1429 E 697TH ST 1525 E 667TH PL 1420 E MARQUETTE RD 7152 S ELLIS AVE 7154 S ELLIS AVE 1449 E 697TH ST 1408 E 667TH PL 1310 E 767TH ST 1439 E 777TH ST 1439 E 777TH ST 1439 E 777TH ST 1431 E MARQUETTE RD 6541 S GREENWOOD AVE 1419 E 667TH PL 7700 S BLACKSTONE AVE 2212 E 71ST ST 1425 E MARQUETTE RD 1936 E 73RD ST 6939 S DORCHESTER AVE 6933 S DORCHESTER AVE 1933 S DORCHESTER AVE 1450 E MARQUETTE RD 1550 S WOODLAWN AVE 1450 E MARQUETTE RD 15648 S DREXEL AVE | Owned by City | PD 43 RT-4 RM-5 RM-5 RS-3 RS-3 RT-4 RM-5 PD 984 B3-2 RS-3 RM-5 RT-4 RM-5 RS-3 RM-5 RT-4 RM-5 RS-3 RM-5 RT-4 RM-5 RT-4 RT-4 RT-4 RT-4 RT-4 RT-4 RT-4 RT-4 | 5 HYDE PARK 5 SOUTH SHORE 5 WOODLAWN 5 WOODLAWN 5 GREATER GRAND CROSSING 5 GREATER GRAND CROSSING 5 SOUTH SHORE 5 WOODLAWN 5 SOUTH SHORE 5 SOUTH SHORE 5 WOODLAWN 5 WOODLAWN 5 WOODLAWN 5 SOUTH SHORE 5 SOUTH SHORE 5 SOUTH SHORE 5 WOODLAWN 5 SOUTH SHORE 5 WOODLAWN 5 WOODLAWN 5 WOODLAWN 5 WOODLAWN 5 WOODLAWN 5 WOODLAWN | Verified Verified Partially Verified Unverified Partially Verified Partially Verified Partially Verified Verified Unverified Unverified Unverified Unverified Unverified Unverified Unverified Unverified Partially Verified | | 9/25/1996 - 4/17/1985 - 6/6/1972 |
| 20-15-104-008-0000 20-23-413-0114-0000 20-23-1226-021-0000 20-23-226-021-0000 20-26-102-039-0000 20-26-102-039-0000 20-23-414-003-0000 20-23-414-003-0000 20-23-227-003-0000 20-26-401-019-0000 20-26-401-019-0000 20-23-21-002-0000 20-23-117-016-0000 20-23-117-016-0000 20-23-217-034-0000 20-23-217-034-0000 20-23-217-034-0000 20-23-117-016-0000 20-23-117-016-0000 20-23-117-016-0000 20-23-117-016-0000 20-23-117-016-0000 20-23-117-016-0000 20-23-117-016-0000 20-23-117-016-0000 20-23-117-016-0000 20-23-117-016-0000 20-23-117-016-0000 20-23-116-013-0000 20-23-116-013-0000 20-23-122-006-0000 20-23-122-006-0000 20-23-220-0214-0000 20-23-220-014-0000 20-23-220-0214-0000 | 5500 S UNIVERSITY AVE 1429 E 69TH ST 1525 E 66TH PL 1420 E MARQUETTE RD 7152 S ELUS AVE 1449 E 69TH ST 1449 E 69TH ST 1449 E 69TH ST 1430 E 75TH ST 1353 E 75TH ST 1431 E MARQUETTE RD 6541 S GREENWOOD AVE 1449 E 69TH PL 7700 S BLACKSTONE AVE 2212 E 71ST ST 1412 E MARQUETTE RD 1916 E 73RD ST 6939 S DORCHESTER AVE 7105 S WOODLAWN AVE 1450 E MARQUETTE RD 6648 S ORCHESTER RVE 7105 S WOODLAWN AVE 1450 E MARQUETTE RD 1440 E MARQUETTE RD 1440 E MARQUETTE RD 1440 E MARQUETTE RD 1440 E MARQUETTE RD | Owned by City | PD 43 RT-4 RM-5 RM-5 RS-3 RT-4 RM-5 PD 984 B3-2 RS-3 RT-4 RM-5 RT-4 RM-5 RS-3 B1-3 RM-5 RT-4 RT-4 RT-4 RT-4 RS-3 RM-5 RT-4 RT-4 RS-3 RM-5 RT-4 RT-4 RT-4 RS-3 RM-5 RT-4 RT-4 RT-4 RT-4 RT-4 RM-5 RT-4 RT-5 RT-4 RT-5 RT-4 RT-5 RT-5 RT-6 | 5 HYDE PARK 5 SOUTH SHORE 5 WOODLAWN 5 WOODLAWN 5 GREATER GRAND CROSSING 5 SOUTH SHORE 5 WOODLAWN 5 SOUTH SHORE 5 SOUTH SHORE 5 SOUTH SHORE 5 WOODLAWN 5 WOODLAWN 5 WOODLAWN 5 SOUTH SHORE 5 WOODLAWN | Verified Verified Verified Partially Verified Unverified Verified Verified Partially Verified Verified Verified Verified Verified Verified Verified Verified Unverified Unverified Unverified Unverified Unverified Unverified Verified Verified Verified Unverified Unverified Unverified | | 9/25/1996 - 4/17/1985 - 6/6/1972 |
| 20-15-104-008-0000 20-23-413-014-0000 20-23-413-014-0000 20-23-220-018-0000 20-26-102-039-0000 20-26-102-039-0000 20-23-227-003-0000 20-23-217-003-0000 20-23-217-003-0000 20-26-402-008-0000 20-26-402-008-0000 20-26-402-008-0000 20-23-217-016-0000 20-23-220-017-0000 20-23-227-034-0000 20-23-225-006-0000 20-23-213-010-0000 20-23-412-018-0000 20-23-412-018-0000 20-23-412-018-0000 20-23-116-013-0000 20-23-122-006-0000 20-23-220-014-0000 20-23-220-014-0000 20-23-220-014-0000 20-23-220-014-0000 20-23-220-014-0000 20-23-220-014-0000 20-23-220-014-0000 20-23-220-014-0000 20-23-220-014-0000 20-23-220-014-0000 20-23-220-014-0000 20-23-220-014-0000 | 5500 S UNIVERSITY AVE 1429 E 697TH ST 1525 E 667TH PL 1420 E MARQUETTE RD 7152 S ELLIS AVE 7154 S ELLIS AVE 1449 E 697TH ST 1430 E 697TH ST 1430 E 757TH ST 1430 E 77TH ST 1439 E 667TH PL 7700 S BLACKSTONE AVE 2212 E 71ST ST 1425 E MARQUETTE RD 1916 E 73RD ST 1939 S DORCHESTER AVE 1933 S DORCHESTER AVE 1450 E MARQUETTE RD 1440 E MARQUETTE RD 1440 E MARQUETTE RD 1442 E MARQUETTE RD 1442 E MARQUETTE RD 1442 E MARQUETTE RD | Owned by City | PD 43 RT-4 RM-5 RM-5 RM-5 RS-3 RT-4 RM-5 PD 984 B3-2 RS-3 RM-5 RT-4 RM-5 RT-4 RM-5 RT-4 RT-4 RT-4 RT-4 RT-4 RT-4 RT-4 RT-4 | 5 HYDE PARK 5 SOUTH SHORE 5 WOODLAWN 5 WOODLAWN 5 GREATER GRAND CROSSING 5 GREATER GRAND CROSSING 5 SOUTH SHORE 5 WOODLAWN 5 SOUTH SHORE 5 SOUTH SHORE 5 WOODLAWN 5 WOODLAWN 5 WOODLAWN 5 WOODLAWN 5 WOODLAWN 5 SOUTH SHORE 5 WOODLAWN | Verified Verified Verified Partially Verified Unverified Partially Verified Unverified | | 9/25/1996 - 4/17/1985 - 6/6/1972 |
| 20-15-104-008-0000 20-23-413-014-0000 20-23-426-021-0000 20-23-220-018-0000 20-26-102-039-0000 20-26-102-040-0000 20-23-414-003-0000 20-23-414-003-0000 20-26-401-019-0000 20-26-401-019-0000 20-26-401-0000 20-23-227-003-0000 20-23-227-034-0000 20-23-227-034-0000 20-23-225-006-0000 20-23-225-006-0000 20-23-412-018-0000 20-23-412-018-0000 20-23-412-018-0000 20-23-316-013-0000 20-23-316-013-0000 20-23-312-010-0000 20-23-312-010-0000 20-23-322-00000 20-23-322-00000 20-23-322-00000 20-23-322-00000 20-23-322-00000 20-23-322-0014-0000 20-23-322-014-0000 20-23-322-014-0000 20-23-320-024-0000 20-23-301-010-0000 | 5500 S UNIVERSITY AVE 1429 E 697TH ST 1525 E 667TH PL 1420 E MARQUETTE RD 7152 S ELLIS AVE 7154 S ELLIS AVE 1449 E 697TH ST 1408 E 667TH PL 1310 E 767TH ST 1439 E 77TH ST 1439 E 77TH ST 1431 E 767TH ST 1431 E 767TH ST 1431 E MARQUETTE RD 6541 S GREENWOOD AVE 1419 E 667TH PL 7700 S BLACKSTONE AVE 2212 E 71ST ST 1425 E MARQUETTE RD 1916 E 73RD ST 6939 S DORCHESTER AVE 6933 S DORCHESTER AVE 1933 S DORCHESTER AVE 1450 E MARQUETTE RD 16504 S GREENWOOD AVE 648 S DREVEL AVE 1440 E MARQUETTE RD 1442 E MARQUETTE RD 1443 E 667TH PL 1443 E 667TH PL 1450 S DORCHESTER AVE | Owned by City | PD 43 RT-4 RM-5 RM-5 RS-3 RS-3 RT-4 RM-5 PD 984 B3-2 RS-3 RM-5 RT-4 RM-5 RS-3 RM-5 RT-4 RM-5 RS-3 RM-5 RT-4 RT-4 RT-4 RT-4 RT-4 RT-4 RT-4 RT-4 | 5 HYDE PARK 5 SOUTH SHORE 5 WOODLAWN 5 WOODLAWN 5 GREATER GRAND CROSSING 5 GREATER GRAND CROSSING 5 SOUTH SHORE 5 WOODLAWN 5 SOUTH SHORE 5 SOUTH SHORE 5 WOODLAWN 5 WOODLAWN 5 WOODLAWN 5 WOODLAWN 5 SOUTH SHORE 6 SOUTH SHORE 5 SOUTH SHORE 6 SOUTH SHORE 5 SOUTH SHORE 6 SOUTH SHORE 5 WOODLAWN 5 SOUTH SHORE | Verified Verified Partially Verified Unverified Verified Partially Verified Verified Unverified Unverified Unverified Unverified Unverified Unverified | | 9/25/1996 - 4/17/1985 - 6/6/1972 |
| 20-15-104-008-0000 20-23-413-0114-0000 20-23-1226-021-0000 20-23-220-0118-0000 20-26-102-039-0000 20-26-102-039-0000 20-23-214-4003-0000 20-23-217-003-0000 20-23-217-003-0000 20-26-401-019-0000 20-26-401-019-0000 20-23-210-017-0000 20-23-217-016-0000 20-23-217-016-0000 20-23-217-016-0000 20-23-217-016-0000 20-23-217-016-0000 20-23-217-016-0000 20-23-217-016-0000 20-23-117-016-0000 20-23-117-016-0000 20-23-117-016-0000 20-23-117-016-0000 20-23-117-016-0000 20-23-117-016-0000 20-23-117-016-0000 20-23-117-016-0000 20-23-122-006-0000 20-23-122-006-0000 20-23-220-014-0000 20-23-220-014-0000 20-23-220-014-0000 20-23-220-014-0000 20-23-220-014-0000 20-23-210-010-0000 20-23-2410-1010-0000 20-23-411-010-0000 20-23-411-010-0000 20-23-411-010-0000 20-23-241-010-0000 | 5500 S UNIVERSITY AVE 1429 E 69TH ST 1525 E 66TH PL 1420 E MARQUETTE RD 7152 S ELLIS AVE 1449 E 69TH ST 1408 E 66TH PL 1408 E 66TH PL 1310 E 76TH ST 1353 E 75TH ST 1414 E MARQUETTE RD 6541 S GREENWOOD AVE 149 E 66TH PL 7700 S BLACKSTONE AVE 2212 E 71ST ST 1412 E MARQUETTE RD 1916 E 73RD ST 6939 S DORCHESTER AVE 6933 S DORCHESTER AVE 7105 S WOODLAWN AVE 1450 E MARQUETTE RD 1440 E MARQUETTE RD 1440 E MARQUETTE RD 1440 E MARQUETTE RD 1440 E MARQUETTE RD 1441 E MARQUETTE RD 1442 E MARQUETTE RD 1442 E MARQUETTE RD 1443 E MARQUETTE RD 1440 E MARQUETTE RD 1463 E 66TH PL 16736 S DORCHESTER AVE 17636 S DORCHESTER AVE | Owned by City | PD 43 RT-4 RM-5 RM-5 RS-3 RT-4 RM-5 PD 984 B3-2 RS-3 RM-5 RT-4 RM-5 RS-3 B1-3 RM-5 RT-4 RT-4 RT-4 RT-4 RS-3 RM-5 RT-4 RT-4 RT-4 RT-4 RS-3 RM-5 RT-4 RT-4 RT-4 RS-3 RM-5 RT-4 RT-4 RT-4 RT-4 RS-3 RM-5 RT-4 RT-4 RT-4 RT-5 RM-5 RM-5 RM-5 | 5 HYDE PARK 5 SOUTH SHORE 5 WOODLAWN 5 WOODLAWN 5 GREATER GRAND CROSSING 5 SOUTH SHORE 5 WOODLAWN 5 SOUTH SHORE 5 SOUTH SHORE 5 SOUTH SHORE 5 SOUTH SHORE 5 WOODLAWN 5 WOODLAWN 5 WOODLAWN 5 SOUTH SHORE 5 WOODLAWN 5 SOUTH SHORE | Verified Verified Verified Partially Verified Unverified Verified Unverified | | 9/25/1996 - 4/17/1985 - 6/6/1972 |
| 20-15-104-008-0000 20-23-413-014-0000 20-23-426-021-0000 20-23-220-018-0000 20-26-102-039-0000 20-26-102-040-0000 20-23-414-003-0000 20-23-414-003-0000 20-26-401-019-0000 20-26-401-019-0000 20-26-401-0000 20-23-227-003-0000 20-23-227-034-0000 20-23-227-034-0000 20-23-225-006-0000 20-23-225-006-0000 20-23-412-018-0000 20-23-412-018-0000 20-23-412-018-0000 20-23-316-013-0000 20-23-316-013-0000 20-23-312-010-0000 20-23-312-010-0000 20-23-322-00000 20-23-322-00000 20-23-322-00000 20-23-322-00000 20-23-322-00000 20-23-322-0014-0000 20-23-322-014-0000 20-23-322-014-0000 20-23-320-024-0000 20-23-301-010-0000 | 5500 S UNIVERSITY AVE 1429 E 697TH ST 1525 E 667TH PL 1420 E MARQUETTE RD 7152 S ELLIS AVE 7154 S ELLIS AVE 1449 E 697TH ST 1408 E 667TH PL 1310 E 767TH ST 1353 E 757TH ST 1439 E 77TH ST 1439 E 77TH ST 1439 E 77TH ST 1439 E 77TH ST 1439 E 667TH PL 7700 S BLACKSTONE AVE 2212 E 71ST ST 1425 E MARQUETTE RD 1916 E 73RD ST 1939 S DORCHESTER AVE 1933 S DORCHESTER AVE 1450 E MARQUETTE RD 1450 S WOODLAWN AVE 1450 E MARQUETTE RD 1404 E MARQUETTE RD 1405 E MOODLAWN AVE 1450 E MARQUETTE RD 1406 E S ODCRCHESTER AVE 1406 E MARQUETTE RD 1406 E S ODCRCHESTER AVE 1406 E MARQUETTE RD 1407 E MARQUETTE RD 1408 E 667TH PL 16736 S DORCHESTER AVE 1708 E 7 1ST ST 2200 E 71ST ST | Owned by City | PD 43 RT-4 RM-5 RM-5 RS-3 RT-4 RM-5 PD 984 B3-2 RS-3 RM-5 RT-4 RM-5 RT-4 RM-5 RT-4 RT-4 RT-4 RT-4 RT-4 RT-4 RT-4 RT-5 RT-4 RT-4 RT-5 RT-4 RT-4 RT-4 RT-4 RT-5 RT-4 RT-4 RT-4 RT-4 RT-5 RT-4 RT-5 RT-4 RT-4 RT-4 RT-5 RT-4 RT-5 RT-4 RT-5 RT-5 RT-4 RT-5 RT-1 | 5 HYDE PARK 5 SOUTH SHORE 5 WOODLAWN 5 WOODLAWN 5 GREATER GRAND CROSSING 5 GREATER GRAND CROSSING 5 SOUTH SHORE 5 WOODLAWN 5 WOODLAWN 5 WOODLAWN 5 WOODLAWN 5 WOODLAWN 5 WOODLAWN 5 SOUTH SHORE 5 WOODLAWN 5 SOUTH SHORE 5 SOUTH SHORE 5 SOUTH SHORE | Verified Verified Verified Partially Verified Unverified | | 9/25/1996 - 4/17/1985 - 6/6/1972 |
| 20-15-104-008-0000 20-23-413-014-0000 20-23-420-01-0000 20-23-220-018-0000 20-26-102-039-0000 20-26-102-039-0000 20-23-214-003-0000 20-23-217-003-0000 20-23-217-003-0000 20-26-402-008-0000 20-26-402-008-0000 20-26-402-008-0000 20-23-217-016-0000 20-23-227-034-0000 20-23-227-034-0000 20-23-225-006-0000 20-23-215-010-0000 20-23-412-018-0000 20-23-412-018-0000 20-23-116-013-0000 20-23-120-010-0000 20-23-120-010-0000 20-23-120-010-0000 20-23-120-010-0000 20-23-120-010-0000 20-23-120-010-0000 20-23-120-010-0000 20-23-220-014-0000 20-23-220-014-0000 20-23-220-014-0000 20-23-220-014-0000 20-23-220-014-0000 20-23-221-010-0000 20-23-221-010-0000 20-23-221-010-0000 20-23-221-010-0000 20-23-221-010-0000 20-23-221-010-0000 20-23-221-010-0000 20-23-221-010-0000 20-23-241-010-0000 20-24-244-28-004-0000 | 5500 S UNIVERSITY AVE 1429 E 69TH ST 1525 E 66TH PL 1420 E MARQUETTE RD 7152 S ELLIS AVE 1449 E 69TH ST 1408 E 66TH PL 1408 E 66TH PL 1310 E 76TH ST 1353 E 75TH ST 1414 E MARQUETTE RD 6541 S GREENWOOD AVE 149 E 66TH PL 7700 S BLACKSTONE AVE 2212 E 71ST ST 1412 E MARQUETTE RD 1916 E 73RD ST 6939 S DORCHESTER AVE 6933 S DORCHESTER AVE 7105 S WOODLAWN AVE 1450 E MARQUETTE RD 1440 E MARQUETTE RD 1440 E MARQUETTE RD 1440 E MARQUETTE RD 1440 E MARQUETTE RD 1441 E MARQUETTE RD 1442 E MARQUETTE RD 1442 E MARQUETTE RD 1443 E MARQUETTE RD 1440 E MARQUETTE RD 1463 E 66TH PL 16736 S DORCHESTER AVE 17636 S DORCHESTER AVE | Owned by City | PD 43 RT-4 RM-5 RM-5 RS-3 RT-4 RM-5 PD 984 B3-2 RS-3 RM-5 RT-4 RM-5 RS-3 B1-3 RM-5 RT-4 RT-4 RT-4 RT-4 RS-3 RM-5 RT-4 RT-4 RT-4 RT-4 RS-3 RM-5 RT-4 RT-4 RT-4 RS-3 RM-5 RT-4 RT-4 RT-4 RT-4 RS-3 RM-5 RT-4 RT-4 RT-4 RT-5 RM-5 RM-5 RM-5 | 5 HYDE PARK 5 SOUTH SHORE 5 WOODLAWN 5 WOODLAWN 5 GREATER GRAND CROSSING 5 SOUTH SHORE 5 WOODLAWN 5 SOUTH SHORE 5 SOUTH SHORE 5 SOUTH SHORE 5 SOUTH SHORE 5 WOODLAWN 5 WOODLAWN 5 WOODLAWN 5 SOUTH SHORE 5 WOODLAWN 5 SOUTH SHORE | Verified Verified Verified Partially Verified Unverified Verified Unverified | | 9/25/1996 - 4/17/1985 - 6/6/1972 |
| 20-15-104-008-0000 20-23-413-014-0000 20-23-413-014-0000 20-23-220-018-0000 20-26-102-039-0000 20-26-102-040-0000 20-23-414-003-0000 20-23-414-003-0000 20-26-401-019-0000 20-26-401-019-0000 20-26-401-009-0000 20-23-117-016-0000 20-23-227-034-0000 20-23-227-034-0000 20-23-227-034-0000 20-23-225-006-0000 20-23-412-050-0000 20-23-412-050-0000 20-23-412-050-0000 20-23-412-050-0000 20-23-412-050-0000 20-23-412-050-0000 20-23-412-050-0000 20-23-412-050-0000 20-23-412-050-0000 20-23-20-050-0000 20-23-20-050-0000 20-23-20-050-0000 20-23-20-050-0000 20-23-20-050-0000 20-23-20-050-0000 20-23-20-050-0000 20-23-20-050-0000 20-23-20-050-0000 20-23-20-050-0000 20-23-20-050-0000 20-23-20-050-0000 20-23-20-050-0000 20-23-20-050-0000 20-23-401-010-0000 20-23-401-010-0000 20-23-401-010-0000 20-23-401-010-0000 20-23-401-010-0000 20-23-401-010-0000 | 5500 S UNIVERSITY AVE 1429 E 69TH ST 1525 E 66TH PL 1420 E MARQUETTE RD 7152 S ELLIS AVE 1449 E 69TH ST 1449 E 69TH ST 1449 E 69TH ST 1436 E 66TH PL 1310 E 76TH ST 1353 E 75TH ST 1414 E MARQUETTE RD 6541 S GREENWOOD AVE 1419 E 66TH PL 7700 S BLACKSTONE AVE 2212 E 71ST ST 1916 E 73RD ST 6939 S DORCHESTER AVE 6933 S DORCHESTER AVE 6933 S DORCHESTER RD 1401 E MARQUETTE RD 1504 S GREENWOOD AVE 6648 S DREXEL AVE 1404 E MARQUETTE RD 1412 E MARQUETTE RD 1414 E MARQUETTE RD 1414 E MARQUETTE RD 1415 E MARQUETTE RD 1416 E MARQUETTE RD 1416 E MARQUETTE RD 1416 E MARQUETTE RD 1416 E MARQUETTE RD 1417 E MARQUETTE RD 1418 E 66TH PL 6736 S DORCHESTER AVE 1708 E 71ST ST 1708 S TODRCHESTER AVE 1708 E 71ST ST 1708 S DORCHESTER AVE 1708 E 71ST ST 1708 S DORCHESTER AVE | Owned by City | PD 43 RT-4 RM-5 RM-5 RS-3 RS-3 RT-4 RM-5 PD 984 B3-2 RS-3 RM-5 RT-4 RM-5 RS-3 RM-5 RT-4 RM-5 RS-3 RM-5 RT-4 RM-5 RT-4 RT-4 RT-4 RT-4 RT-4 RT-4 RT-4 RT-4 | 5 HYDE PARK 5 SOUTH SHORE 5 WOODLAWN 5 WOODLAWN 5 GREATER GRAND CROSSING 5 GREATER GRAND CROSSING 5 SOUTH SHORE 5 WOODLAWN 5 SOUTH SHORE 5 SOUTH SHORE 5 WOODLAWN 5 WOODLAWN 5 WOODLAWN 5 SOUTH SHORE 5 WOODLAWN 5 SOUTH SHORE 5 SOUTH SHORE 5 SOUTH SHORE 5 SOUTH SHORE | Verified Verified Verified Partially Verified Unverified | | 9/25/1996 - 4/17/1985 - 6/6/1972 |
| 20-15-104-008-0000 20-23-413-0114-0000 20-23-1226-021-0000 20-23-220-0118-0000 20-26-102-039-0000 20-26-102-039-0000 20-23-414-003-0000 20-23-414-003-0000 20-23-414-003-0000 20-26-401-019-0000 20-26-401-019-0000 20-23-117-016-0000 20-23-117-016-0000 20-23-117-016-0000 20-23-127-034-0000 20-23-127-034-0000 20-23-121-0000 20-23-121-0000 20-23-121-0000 20-23-121-0000 20-23-121-00000 20-23-122-006-0000 20-23-122-006-0000 20-23-122-006-0000 20-23-122-006-0000 20-23-122-006-0000 20-23-122-006-0000 20-23-122-006-0000 20-23-122-006-0000 20-23-122-006-0000 20-23-122-006-0000 20-23-122-006-0000 20-23-122-006-0000 20-23-122-006-0000 20-23-121-0000 20-23-121-00000 20-23-121-00000 20-23-121-00000 20-23-121-00000 20-23-121-00000 20-23-121-00000 20-23-20-011-00000 20-23-20-011-00000 20-23-20-011-00000 20-23-20-011-00000 20-23-20-011-00000 20-23-20-011-00000 20-23-20-011-00000 20-23-20-011-00000 20-23-20-011-00000 20-23-20-011-00000 20-23-20-011-00000 20-23-20-011-00000 20-23-20-011-00000 20-23-20-011-00000 20-23-20-011-00000 20-23-20-011-00000 20-23-20-011-00000 20-23-20-011-00000 20-23-20-011-00000 20-23-20-011-00000 20-23-20-011-00000 20-23-20-011-00000 20-23-20-011-00000 20-23-20-011-00000 20-23-20-011-00000 | 5500 S UNIVERSITY AVE 1429 E 69TH ST 1525 E 66TH PL 1420 E MARQUETTE RD 7152 S ELLIS AVE 1449 E 69TH ST 1408 E 66TH PL 1430 E 75TH ST 1430 E 75TH ST 1431 E 75TH ST 1431 E 77TH ST 1432 E 77TH ST 1433 E 77TH ST 1434 E 77TH ST 1434 E 77TH ST 1435 E 77TH ST 1436 E 77TH ST 1436 E 77TH ST 1436 E 77TH ST 1437 E | Owned by City | PD 43 RT-4 RM-5 RM-5 RM-5 RS-3 RT-4 RM-5 PD 984 B3-2 RS-3 RM-5 RT-4 RM-5 RS-3 B1-3 RM-5 RT-4 RT-4 RT-4 RS-3 RM-5 RT-4 RT-4 RT-4 RS-3 RM-5 RT-4 RT-4 RT-4 RT-4 RT-4 RT-4 RT-5 RM-5 RM-5 RM-5 RM-5 RT-4 RT-4 RT-4 RT-4 RT-4 RT-4 RT-4 RT-4 | 5 HYDE PARK 5 SOUTH SHORE 5 WOODLAWN 5 WOODLAWN 5 GREATER GRAND CROSSING 5 SOUTH SHORE 5 WOODLAWN 5 SOUTH SHORE 5 SOUTH SHORE 5 SOUTH SHORE 5 WOODLAWN 5 WOODLAWN 5 WOODLAWN 5 SOUTH SHORE | Verified Verified Verified Partially Verified Unverified Verified Partially Verified Verified Verified Unverified | | 9/25/1996 - 4/17/1985 - 6/6/1972 |
| 20-15-104-008-0000 20-23-413-014-0000 20-23-420-01-0000 20-23-220-018-0000 20-26-102-039-0000 20-26-102-039-0000 20-23-214-003-0000 20-23-217-003-0000 20-23-217-003-0000 20-26-402-008-0000 20-26-402-008-0000 20-26-402-008-0000 20-23-217-016-0000 20-23-227-034-0000 20-23-227-034-0000 20-23-225-006-0000 20-23-215-010-0000 20-23-412-018-0000 20-23-412-018-0000 20-23-116-013-0000 20-23-120-0000 20-23-120-0000 20-23-120-0000 20-23-120-0000 20-23-116-010000 20-23-120-0000 20-23-120-0000 20-23-120-0000 20-23-120-0000 20-23-220-014-0000 20-23-220-014-0000 20-23-220-014-0000 20-23-220-014-0000 20-23-220-024-0000 20-23-220-024-0000 20-23-23-401-010-0000 20-23-23-401-010-0000 20-23-401-010-0000 20-23-401-010-0000 20-23-200-03-0000 20-23-401-010-0000 20-23-401-011-00000 20-25-208-039-0000 20-25-208-039-0000 20-25-208-039-0000 20-25-208-039-0000 20-25-208-039-0000 | 5500 S UNIVERSITY AVE 1429 E 697TH ST 1525 E 667TH PL 1420 E MARQUETTE RD 7152 S ELLIS AVE 7154 S ELLIS AVE 1449 E 697TH ST 1430 E 667TH PL 1310 E 767TH ST 1353 E 757TH ST 1439 E 777TH ST 1439 E 777TH ST 1431 E 77TH ST 1431 E 77TH ST 1431 E 77TH ST 1431 E 667TH PL 1431 E 667TH PL 1431 E 667TH PL 1431 E 74TH ST 1432 E 74TH ST 1425 E MARQUETTE RD 1916 E 73RD ST 1939 S DORCHESTER AVE 1933 S DORCHESTER AVE 1450 E MARQUETTE RD 1442 E MARQUETTE RD 1450 S DORCHESTER AVE 1708 E 71ST ST 12000 E 71ST ST 1238 S DORCHESTER AVE 1748 S DORCHESTER AVE 1748 S DORCHESTER AVE 1758 S DORCHESTER AVE | Owned by City | PD 43 RT-4 RM-5 RM-5 RS-3 RT-4 RM-5 PD 984 B3-2 RS-3 RT-4 RM-5 RT-4 RM-5 RT-4 RM-5 RT-4 RT-4 RT-4 RT-4 RT-4 RT-4 RT-4 RT-4 | 5 HYDE PARK 5 SOUTH SHORE 5 WOODLAWN 5 WOODLAWN 5 GREATER GRAND CROSSING 5 GREATER GRAND CROSSING 5 SOUTH SHORE 5 SOUTH SHORE 5 SOUTH SHORE 5 SOUTH SHORE 5 WOODLAWN 5 WOODLAWN 5 WOODLAWN 5 WOODLAWN 6 WOODLAWN 5 SOUTH SHORE | Verified Verified Verified Partially Verified Unverified | | 9/25/1996 - 4/17/1985 - 6/6/1972 |
| 20-15-104-008-0000 20-23-413-014-0000 20-23-413-014-0000 20-23-220-018-0000 20-26-102-039-0000 20-26-102-039-0000 20-23-227-003-0000 20-23-217-003-0000 20-23-217-003-0000 20-26-402-008-0000 20-26-402-008-0000 20-26-402-008-0000 20-23-217-016-0000 20-23-220-017-0000 20-23-217-016-0000 20-23-227-034-0000 20-23-225-006-0000 20-23-212-010-0000 20-23-412-018-0000 20-23-412-018-0000 20-23-116-013-0000 20-23-122-004-0000 20-23-220-014-0000 20-23-220-014-0000 20-23-220-014-0000 20-23-220-014-0000 20-23-220-014-0000 20-23-220-014-0000 20-23-220-014-0000 20-23-220-014-0000 20-23-220-014-0000 20-23-220-014-0000 20-23-220-014-0000 20-23-220-014-0000 20-23-220-014-0000 20-23-210-010-0000 20-23-401-010-0000 20-23-401-010-0000 20-24-24-28-004-0000 20-25-208-039-0000 20-26-121-015-0000 20-26-421-015-0000 20-23-412-019-0000 20-23-412-019-0000 20-23-412-019-0000 20-23-412-019-0000 | 5500 S UNIVERSITY AVE 1429 E 69TH ST 1525 E 66TH PL 1420 E MARQUETTE RD 7152 S ELLIS AVE 1449 E 69TH ST 1449 E 69TH ST 1449 E 69TH ST 1436 E 66TH PL 1310 E 76TH ST 1353 E 75TH ST 1414 E MARQUETTE RD 6541 S GREENWOOD AVE 1419 E 66TH PL 7700 S BLACKSTONE AVE 2212 E 71ST ST 1916 E 73RD ST 6939 S DORCHESTER AVE 6933 S DORCHESTER AVE 7105 S WOODLAWN AVE 1450 E MARQUETTE RD 1401 E MARQUETTE RD 1402 E MARQUETTE RD 1403 E MARQUETTE RD 1404 E MARQUETTE RD 1405 E MARQUETTE RD 1405 E MARQUETTE RD 1401 E MARQUETTE RD 1402 E MARQUETTE RD 1402 E MARQUETTE RD 1403 E MARQUETTE RD 1404 E MARQUETTE RD 1403 E 66TH PL 6736 S DORCHESTER AVE 1708 E 71ST ST 2200 E 71ST ST 6738 S DORCHESTER AVE 1708 S 71ST ST 6738 S DORCHESTER AVE 1708 S 71ST ST 6738 S DORCHESTER AVE 1739 S GREENWOOD AVE | Owned by City | PD 43 RT-4 RM-5 RM-5 RS-3 RT-4 RM-5 PD 984 B3-2 RS-3 RM-5 RT-4 RM-5 RT-4 RM-5 RT-4 RT-4 RT-4 RT-4 RT-5 RT-4 RT-5 RT-4 RT-4 RT-5 RT-5 RT-4 RT-4 RT-4 RT-5 RT-4 RT-5 RT-4 RT-4 RT-5 RT-5 RT-4 RT-7 RT-7 RT-7 RT-7 RT-7 RT-7 RT-7 RT-7 | 5 HYDE PARK 5 SOUTH SHORE 5 WOODLAWN 5 WOODLAWN 5 GREATER GRAND CROSSING 5 SOUTH SHORE 5 WOODLAWN 5 SOUTH SHORE 6 SOUTH SHORE 7 SOUTH SHORE 7 SOUTH SHORE 8 SOUTH SHORE 9 SOUTH SHORE 9 SOUTH SHORE 1 SOUTH SHORE 1 SOUTH SHORE 5 SOUTH SHORE | Verified Verified Verified Partially Verified Unverified | | 9/25/1996 - 4/17/1985 - 6/6/1972 |
| 20-15-104-008-0000 20-23-413-0114-0000 20-23-1226-021-0000 20-23-226-021-0000 20-26-102-039-0000 20-26-102-039-0000 20-23-214-4003-0000 20-23-214-4003-0000 20-23-217-003-0000 20-26-401-019-0000 20-26-401-019-0000 20-26-401-0000 20-23-210-0000 20-23-117-016-0000 20-23-117-016-0000 20-23-117-016-0000 20-23-117-016-0000 20-23-117-016-0000 20-23-117-016-0000 20-23-117-016-0000 20-23-117-016-0000 20-23-117-016-0000 20-23-117-016-0000 20-23-117-016-0000 20-23-117-016-0000 20-23-117-016-0000 20-23-117-016-0000 20-23-117-016-0000 20-23-117-016-0000 20-23-117-016-0000 20-23-117-016-0000 20-23-117-016-0000 20-23-117-016-0000 20-23-117-016-0000 20-23-117-016-0000 20-23-117-016-0000 20-23-117-016-0000 20-23-117-016-0000 20-23-117-016-0000 20-23-117-010000 20-23-117-0000 20-23-117-0000 20-23-117-0000 20-23-117-0000 20-23-117-0000 20-23-117-0000 20-23-117-0000 20-23-117-0000 20-23-117-0000 20-23-117-0000 20-23-117-0000 | 5500 S UNIVERSITY AVE 1429 E 69TH ST 1525 E 66TH PL 1420 E MARQUETTE RD 7152 S ELUS AVE 1449 E 69TH ST 1440 E 69TH ST 1430 E 75TH ST 1353 E 75TH ST 1431 E 75TH ST 1414 E MARQUETTE RD 6541 S GREENWOOD AVE 1449 E 69TH PL 7700 S BLACKSTONE AVE 2212 E 71ST ST 1415 E 71ST ST 6939 S DORCHESTER AVE 6933 S DORCHESTER RD 1400 E MARQUETTE RD 1401 E MARQUETTE RD 1503 S WOODLAWN AVE 1450 E MARQUETTE RD 1401 E 73RD ST 6939 S DORCHESTER AVE 7105 S WOODLAWN AVE 1450 E MARQUETTE RD 1401 E MARQUETTE RD 1402 E MARQUETTE RD 1403 E 66TH PL 6736 S DORCHESTER AVE 1708 E 71ST ST 2200 E 71ST ST 2200 E 71ST ST 2200 E 71ST ST 2300 S GREENWOOD AVE 1441 E 71TH ST 16935 S DORCHESTER AVE 7339 S GREENWOOD AVE 1441 E 71TH ST 16935 S DORCHESTER RVE 7339 S GREENWOOD AVE 1441 E 71TH ST 16935 S DORCHESTER RVE | Owned by City | PD 43 RT-4 RM-5 RM-5 RS-3 RT-4 RM-5 PD 984 B3-2 RS-3 RM-5 RT-4 RM-5 RS-3 B1-3 RM-5 RT-4 RT-4 RS-3 RM-5 RT-4 RT-4 RS-3 RM-5 RT-4 RT-4 RT-4 RT-4 RT-4 RT-4 RT-4 RT-4 | 5 HYDE PARK 5 SOUTH SHORE 5 WOODLAWN 5 WOODLAWN 5 GREATER GRAND CROSSING 5 SOUTH SHORE 5 WOODLAWN 5 SOUTH SHORE 5 SOUTH SHORE 5 SOUTH SHORE 5 WOODLAWN 5 WOODLAWN 5 WOODLAWN 5 SOUTH SHORE 5 WOODLAWN 5 WOODLAWN 5 WOODLAWN 5 WOODLAWN 5 WOODLAWN 5 SOUTH SHORE | Verified Verified Verified Verified Unverified | | 9/25/1996 - 4/17/1985 - 6/6/1972 |
| 20-15-104-008-0000 20-23-413-0114-0000 20-23-413-0114-0000 20-23-226-021-0000 20-26-102-039-0000 20-26-102-039-0000 20-23-214-003-0000 20-23-217-03-0000 20-23-217-03-0000 20-26-401-019-0000 20-26-401-019-0000 20-26-421-002-0000 20-23-217-016-0000 20-23-217-016-0000 20-23-217-016-0000 20-23-217-016-0000 20-23-217-010-0000 20-23-217-010-0000 20-23-412-010-0000 20-23-412-010-0000 20-23-412-010-0000 20-23-212-010-0000 20-23-212-010-0000 20-23-212-010-0000 20-23-212-010-0000 20-23-121-010-0000 20-23-121-010-0000 20-23-121-010-0000 20-23-121-010-0000 20-23-121-010-0000 20-23-121-010-0000 20-23-121-010-0000 20-23-121-010-0000 20-23-121-010-0000 20-23-121-010-0000 20-23-121-010-0000 20-23-121-010-0000 20-23-121-010-0000 20-23-121-010-0000 20-23-121-010-0000 20-23-121-010-0000 20-23-121-010-0000 20-23-121-010-0000 20-23-121-010-0000 20-23-121-010-0000 20-23-121-010-0000 20-23-121-010-0000 20-23-121-010-0000 20-23-121-010-0000 20-23-121-010-0000 20-23-121-010-0000 20-23-121-010-0000 20-23-121-010-0000 20-23-121-010-0000 20-23-121-010-0000 20-23-121-010-0000 20-23-121-010-0000 20-23-121-010-0000 20-23-121-010-0000 20-23-121-010-0000 20-23-121-010-0000 20-23-121-010-0000 20-23-121-010-0000 20-23-121-010-0000 20-23-121-010-0000 20-23-121-010-0000 20-23-121-010-0000 20-23-121-010-0000 20-23-121-010-0000 20-23-121-010-0000 20-23-121-010-0000 20-23-121-010-0000 20-23-121-010-0000 20-23-121-010-0000 20-23-121-010-0000 20-23-121-010-0000 20-23-121-010-0000 20-23-121-010-0000 20-23-121-010-0000 20-23-121-010-0000 20-23-121-010-0000 20-23-121-010-0000 | 5500 S UNIVERSITY AVE 1429 E 69TH ST 1525 E 66TH PL 1420 E MARQUETTE RD 7154 S ELLIS AVE 1449 E 69TH ST 1408 E 66TH PL 1430 E 75TH ST 1438 E 75TH ST 1439 E 77TH ST 1431 E 77TH ST 1432 E 77TH ST 1432 E 77TH ST 1431 E 77TH ST 1432 E 77TH ST 1432 E 77TH ST 1432 E 77TH ST 1433 E 77TH ST 1434 E 77TH ST 1435 E 77TH ST 1436 E 77TH ST 1436 E 77TH ST 1437 E 77TH ST 1437 E 77TH ST 1438 E 77TH ST 1438 E 77TH ST 1438 E 77TH ST 1439 E 77TH ST 1430 E | Owned by City | PD 43 RT-4 RM-5 RM-5 RS-3 RT-4 RM-5 PD 984 B3-2 RS-3 RM-5 RT-4 RM-5 RS-3 B1-3 RM-5 RT-4 RT-4 RT-4 RT-4 RT-5 RT-4 RT-5 RT-4 RT-4 RT-5 RT-4 RT-6 RT-7 RT-1 RT-1 RT-1 RT-1 RT-1 RT-1 RT-1 RT-1 | 5 HYDE PARK 5 SOUTH SHORE 5 WOODLAWN 5 WOODLAWN 5 GREATER GRAND CROSSING 5 GREATER GRAND CROSSING 5 SOUTH SHORE 5 WOODLAWN 5 SOUTH SHORE | Verified Verified Verified Partially Verified Unverified Verified Verified Verified | | 9/25/1996 - 4/17/1985 - 6/6/1972 |
| 20-15-104-008-0000 20-23-413-014-0000 20-23-413-014-0000 20-23-220-018-0000 20-26-102-039-0000 20-26-102-039-0000 20-23-227-003-0000 20-23-217-003-0000 20-23-217-003-0000 20-26-402-008-0000 20-26-402-008-0000 20-26-402-008-0000 20-23-217-016-0000 20-23-220-017-0000 20-23-217-016-0000 20-23-227-034-0000 20-23-227-034-0000 20-23-213-010-0000 20-23-412-018-0000 20-23-412-018-0000 20-23-412-018-0000 20-23-116-013-0000 20-23-120-0000 20-23-120-0000 20-23-120-0000 20-23-116-010-0000 20-23-220-014-0000 20-23-220-014-0000 20-23-220-014-0000 20-23-220-014-0000 20-23-220-014-0000 20-23-220-014-0000 20-23-220-014-0000 20-23-210-010-0000 20-23-401-010-0000 20-23-401-010-0000 20-23-401-010-0000 20-23-401-010-0000 20-23-401-010-0000 20-23-401-010-0000 20-23-401-010-0000 20-23-401-010-0000 20-23-412-019-0000 20-23-412-019-0000 20-23-226-005-0000 20-23-226-005-0000 20-23-226-005-0000 20-23-226-005-0000 | 5500 S UNIVERSITY AVE 1429 E 697TH ST 1525 E 667TH PL 1420 E MARQUETTE RD 7152 S ELLIS AVE 7154 S ELLIS AVE 1449 E 697TH ST 1430 E 757TH ST 1430 E 757TH ST 1430 E 757TH ST 1431 E 757TH ST 1431 E 757TH ST 1431 E 757TH ST 1432 E 715T ST 1434 E 667TH PL 1431 E 667TH PL 1431 E 757TH ST 1441 E MARQUETTE RD 6541 S GREENWOOD AVE 1419 E 667TH PL 1419 E 667TH PL 1425 E MARQUETTE RD 1916 E 73RD ST 6939 S DORCHESTER AVE 6933 S DORCHESTER AVE 1405 E MARQUETTE RD 1442 E MARQUETTE RD 1443 E 667TH PL 6736 S DORCHESTER AVE 1708 E 71ST ST 12000 E 71ST ST 6738 S DORCHESTER AVE 1744 S MERRILL AVE 7339 S GREENWOOD AVE 1441 E 77TH ST 6935 S DORCHESTER AVE 6411 S BLACKSTONE AVE 6411 S BLACKSTONE AVE | Owned by City | PD 43 RT-4 RM-5 RM-5 RS-3 RT-4 RM-5 RS-3 RT-4 RM-5 RS-3 RM-5 RT-4 RM-5 RT-4 RM-5 RT-4 RT-4 RT-4 RT-4 RT-5 RT-4 RT-5 RT-4 RT-4 RT-7 RT-7 RT-8 RT-8 RT-9 RT-1 RT-1 | 5 HYDE PARK 5 SOUTH SHORE 5 WOODLAWN 5 WOODLAWN 5 GREATER GRAND CROSSING 5 GREATER GRAND CROSSING 5 SOUTH SHORE 5 SOUTH SHORE 5 SOUTH SHORE 5 WOODLAWN 5 WOODLAWN 5 WOODLAWN 5 WOODLAWN 6 WOODLAWN 6 SOUTH SHORE 5 SOUTH SHORE 5 SOUTH SHORE 6 SOUTH SHORE 6 SOUTH SHORE 7 SOUTH SHORE 8 SOUTH SHORE 9 SOUTH SHORE 9 SOUTH SHORE 10 SOUTH SHORE 11 SOUTH SHORE 11 SOUTH SHORE 12 SOUTH SHORE 13 SOUTH SHORE 14 SOUTH SHORE 15 SOUTH SHORE 16 SOUTH SHORE 17 SOUTH SHORE 17 SOUTH SHORE 18 SOUTH SHORE | Verified Verified Verified Partially Verified Unverified Verified Unverified Verified Verified Verified Verified Verified | | 9/25/1996 - 4/17/1985 - 6/6/1972 |
| 20-15-104-008-0000 20-23-413-011-0000 20-23-122-0118-0000 20-26-102-039-0000 20-26-102-039-0000 20-23-212-018-0000 20-23-214-4003-0000 20-23-214-4003-0000 20-23-21-102-0000 20-23-21-102-0000 20-23-21-102-0000 20-23-21-102-0000 20-23-21-0000 20-23-117-016-0000 20-23-117-016-0000 20-23-117-016-0000 20-23-117-016-0000 20-23-117-016-0000 20-23-117-016-0000 20-23-117-016-0000 20-23-117-016-0000 20-23-117-016-0000 20-23-117-016-0000 20-23-117-016-0000 20-23-117-016-0000 20-23-117-016-0000 20-23-117-016-0000 20-23-117-016-0000 20-23-117-016-0000 20-23-117-016-0000 20-23-117-016-0000 20-23-117-016-0000 20-23-117-016-0000 20-23-117-016-0000 20-23-117-016-0000 20-23-117-016-0000 20-23-117-016-0000 20-23-117-016-0000 20-23-117-016-0000 20-23-117-016-0000 20-23-117-016-0000 20-23-117-016-0000 20-23-117-016-0000 20-23-117-016-0000 20-23-117-016-0000 20-23-117-0000 20-23-117-0000 20-23-117-0000 20-23-117-0000 20-23-117-0000 20-23-117-0000 20-23-117-0000 20-23-117-0000 20-23-117-0000 20-23-117-0000 20-23-117-0000 20-23-117-0000 20-23-117-0000 20-23-117-0000 20-23-117-0000 20-23-117-0000 20-23-117-0000 20-23-117-0000 20-23-117-0000 20-23-117-0000 20-23-117-0000 20-23-117-0000 20-23-117-0000 20-23-117-0000 20-23-117-0000 | 5500 S UNIVERSITY AVE 1429 E 69TH ST 1525 E 66TH PL 1420 E MARQUETTE RD 7152 S ELUS AVE 1449 E 69TH ST 1408 E 66TH PL 1408 E 66TH PL 14108 E 66TH PL 14108 E 66TH PL 14108 E 66TH PT 14109 E 77TH ST 1414 E MARQUETTE RD 1419 E 66TH PL 1700 S BLACKSTONE AVE 2212 E 71ST ST 1415 E 71ST ST 1416 E 73RD ST 16939 S DORCHESTER AVE 1405 E MARQUETTE RD 1505 S WOODLAWN AVE 1450 E MARQUETTE RD 1401 E 73RD ST 1410 E 73RD ST 1411 E 73RD ST | Owned by City | PD 43 RT-4 RM-5 RM-5 RS-3 RT-4 RM-5 PD 984 B3-2 RS-3 RT-4 RM-5 RT-4 RM-5 RS-3 B1-3 RM-5 RT-4 RT-4 RS-3 RM-5 RT-4 RT-4 RS-3 RM-5 RT-4 RT-4 RT-4 RS-3 RM-5 RT-4 RT-4 RT-4 RT-5 RM-5 RT-4 RT-4 RT-5 RM-5 RT-4 RT-4 RT-4 RT-5 RM-5 RT-4 RT-4 RT-4 RT-5 RM-5 RM-5 RT-4 RT-4 RT-4 RT-5 RM-5 RM-5 RM-5 RT-4 RT-4 RT-4 RT-4 RT-5 RM-5 RT-4 RT-4 RT-4 RT-4 RT-4 RT-4 RT-4 RT-4 | 5 HYDE PARK 5 SOUTH SHORE 5 WOODLAWN 5 WOODLAWN 5 GREATER GRAND CROSSING 5 SOUTH SHORE 5 WOODLAWN 5 SOUTH SHORE 5 SOUTH SHORE 5 SOUTH SHORE 5 WOODLAWN 5 WOODLAWN 5 SOUTH SHORE 6 SOUTH SHORE 5 SOUTH SHORE 6 SOUTH | Verified Verified Verified Verified Unverified | | 9/25/1996 - 4/17/1985 - 6/6/1972 |
| 20-15-104-008-0000 20-23-413-0114-0000 20-23-413-0114-0000 20-23-226-021-0000 20-26-102-039-0000 20-26-102-039-0000 20-23-214-003-0000 20-23-217-03-0000 20-23-217-03-0000 20-26-401-019-0000 20-26-401-019-0000 20-26-421-002-0000 20-23-217-016-0000 20-23-227-034-0000 20-23-227-034-0000 20-23-227-034-0000 20-23-217-010-0000 20-23-412-009-0000 20-23-412-009-0000 20-23-412-010-0000 20-23-212-00000 20-23-212-00000 20-23-212-00000 20-23-212-00000 20-23-212-00000 20-23-122-00000 20-23-122-00000 20-23-121-00000 20-23-121-010-0000 20-23-121-010-0000 20-23-121-010-0000 20-23-121-010-0000 20-23-121-010-0000 20-23-121-010-0000 20-23-121-010-0000 20-23-121-010-0000 20-23-121-010-0000 20-23-121-010-0000 20-23-121-010-0000 20-23-121-010-0000 20-23-121-010-0000 20-23-121-010-0000 20-23-121-010-0000 20-23-121-010-0000 20-23-121-010-0000 20-23-121-010-0000 20-23-121-010-0000 20-23-121-010-0000 20-23-121-010-0000 20-23-121-010-0000 20-23-121-010-0000 20-23-121-010-0000 20-23-121-010-0000 20-23-121-010-0000 20-23-121-010-0000 20-23-121-010-0000 20-23-121-010-0000 20-23-121-010-0000 20-23-121-010-0000 20-23-121-010-0000 20-23-121-010-0000 20-23-121-010-0000 20-23-121-010-0000 20-23-121-010-0000 20-23-121-010-0000 20-23-121-010-0000 20-23-121-010-0000 20-23-121-010-0000 20-23-121-010-0000 20-23-121-010-0000 20-23-121-010-0000 20-23-121-010-0000 | 5500 S UNIVERSITY AVE 1429 E 69TH ST 1525 E 66TH PL 1420 E MARQUETTE RD 7154 S ELLIS AVE 1449 E 69TH ST 1408 E 66TH PL 1430 E 75TH ST 1438 E 75TH ST 1439 E 77TH ST 1430 S BLACKSTONE AVE 1450 E MARQUETTE RD 1450 S WOODLAWN AVE 1450 E MARQUETTE RD 1403 E 66TH PL 6736 S DORCHESTER AVE 1404 E MARQUETTE RD 1403 E 66TH PL 6736 S DORCHESTER AVE 1408 E 71ST ST 1200 E 71ST ST 121ST ST 12 | Owned by City | PD 43 RT-4 RM-5 RM-5 RS-3 RT-4 RM-5 PD 984 B3-2 RS-3 RM-5 RT-4 RM-5 RS-3 B1-3 RM-5 RT-4 RT-4 RT-4 RT-4 RT-5 RT-4 RT-5 RT-4 RT-4 RT-5 RT-4 RT-4 RT-5 RM-5 RT-4 RT-4 RT-7 RT-4 RT-8 RT-9 RM-5 RT-4 RT-1 RT-4 RT-1 RT-1 RT-1 RT-1 RT-1 RT-1 RT-1 RT-1 | 5 HYDE PARK 5 SOUTH SHORE 5 WOODLAWN 5 WOODLAWN 5 GREATER GRAND CROSSING 5 GREATER GRAND CROSSING 5 SOUTH SHORE 5 WOODLAWN 5 WOODLAWN 5 WOODLAWN 5 WOODLAWN 5 WOODLAWN 5 WOODLAWN 5 SOUTH SHORE 6 SOUTH SHORE 7 SOUTH SHORE | Verified Verified Verified Partially Verified Unverified | | 9/25/1996 - 4/17/1985 - 6/6/1972 |
| 20-15-104-008-0000 20-23-413-014-0000 20-23-413-014-0000 20-23-220-018-0000 20-26-102-039-0000 20-26-102-039-0000 20-23-217-003-0000 20-23-217-003-0000 20-23-217-003-0000 20-26-402-0000 20-26-402-0000 20-26-402-0000 20-23-217-016-0000 20-23-227-034-0000 20-23-227-034-0000 20-23-225-006-0000 20-23-218-0000 20-23-218-0000 20-23-412-018-0000 20-23-412-018-0000 20-23-412-018-0000 20-23-220-019-0000 20-23-220-019-0000 20-23-220-019-0000 20-23-220-019-0000 20-23-220-019-0000 20-23-220-019-0000 20-23-220-019-0000 20-23-220-019-0000 20-23-220-019-0000 20-23-210-010-0000 20-23-210-010-0000 20-23-210-010-0000 20-23-210-010-0000 20-23-210-010-0000 20-23-210-010-0000 20-23-210-010-0000 20-23-210-010-0000 20-23-210-010-0000 20-23-210-010-0000 20-23-210-010-0000 20-23-210-010-0000 20-23-210-010-0000 20-23-204-007-0000 20-23-204-007-0000 20-23-204-007-0000 20-23-204-007-0000 20-23-204-007-0000 20-23-204-007-0000 20-23-204-007-0000 20-23-204-007-0000 20-25-202-204-0000 20-25-202-204-0000 20-25-202-204-0000 20-25-202-204-0000 20-25-202-204-0000 20-25-202-204-0000 20-25-202-204-0000 20-25-202-204-0000 20-26-421-001-0000 | 5500 S UNIVERSITY AVE 1429 E 697H ST 1525 E 667TH PL 1420 E MARQUETTE RD 7152 S ELLIS AVE 7154 S ELLIS AVE 1449 E 697H ST 1408 E 667TH PL 1310 E 767TH ST 1333 E 757TH ST 1439 E 777TH ST 1439 E 777TH ST 1431 E 77TH ST 1431 E 77TH ST 1431 E 77TH ST 1432 E 71ST ST 1425 E MARQUETTE RD 6541 S GREENWOOD AVE 1419 E 667TH PL 1700 S BLACKSTONE AVE 2212 E 71ST ST 1425 E MARQUETTE RD 1916 E 73RD ST 6939 S DORCHESTER AVE 6933 S DORCHESTER AVE 1405 E MARQUETTE RD 1442 E MARQUETTE RD 1443 E 667TH PL 6736 S DORCHESTER AVE 1708 E 71ST ST 2200 E 71ST ST 6738 S DORCHESTER AVE 1744 S MERRILL AVE 1744 S MERRILL AVE 1745 S DORCHESTER AVE 1745 S DORCHESTER AVE 16415 S DORCHESTER AVE 16415 S DORCHESTER AVE 16415 S DORCHESTER AVE 16415 S BLACKSTONE AVE 1512 E MARQUETTE RD 1708 S BLACKSTONE AVE 1713 S PACKTON AVE 1133 S PACKTON AVE 1133 S PACKTON AVE 1133 S PACKTON AVE | Owned by City | PD 43 RT-4 RM-5 RM-5 RS-3 RT-4 RM-5 RS-3 RT-4 RM-5 RS-3 RM-5 RT-4 RM-5 RT-4 RM-5 RS-3 B1-3 RM-5 RT-4 RT-4 RT-4 RT-4 RT-5 RT-4 RT-5 RT-4 RT-4 RT-5 RT-4 RT-4 RT-5 RT-4 RT-4 RT-5 RT-4 RT-4 RT-7 RT-7 RT-8 RT-8 RT-9 RT-9 RT-1 | 5 HYDE PARK 5 SOUTH SHORE 5 WOODLAWN 5 WOODLAWN 5 GREATER GRAND CROSSING 5 GREATER GRAND CROSSING 5 SOUTH SHORE 5 SOUTH SHORE 5 SOUTH SHORE 5 SOUTH SHORE 5 WOODLAWN 5 WOODLAWN 5 WOODLAWN 6 WOODLAWN 6 WOODLAWN 6 SOUTH SHORE 6 SOUTH SHORE 7 SOUTH SHORE 8 SOUTH SHORE 9 SOUTH SHORE 10 SOUTH SHORE 11 SHORE 11 SHORE 12 SOUTH SHORE 13 SOUTH SHORE 14 SOUTH SHORE 15 SOUTH SHORE | Verified Verified Verified Partially Verified Unverified | | 9/25/1996 - 4/17/1985 - 6/6/1972 |
| 20-15-104-008-0000 20-23-413-011-0000 20-23-122-0118-0000 20-26-102-039-0000 20-26-102-039-0000 20-23-212-018-0000 20-23-214-003-0000 20-23-414-003-0000 20-23-414-003-0000 20-26-401-019-0000 20-26-401-019-0000 20-23-210-0000 20-23-117-016-0000 20-23-117-016-0000 20-23-117-016-0000 20-23-117-016-0000 20-23-117-016-0000 20-23-117-016-0000 20-23-117-016-0000 20-23-117-016-0000 20-23-117-016-0000 20-23-117-016-0000 20-23-117-016-0000 20-23-117-016-0000 20-23-117-016-0000 20-23-117-016-0000 20-23-117-016-0000 20-23-117-016-0000 20-23-117-016-0000 20-23-117-016-0000 20-23-117-016-0000 20-23-117-016-0000 20-23-117-016-0000 20-23-117-016-0000 20-23-117-016-0000 20-23-117-016-0000 20-23-117-016-0000 20-23-117-016-0000 20-23-117-016-0000 20-23-117-016-0000 20-23-117-016-0000 20-23-117-016-0000 20-23-117-016-0000 20-23-117-016-0000 20-23-117-016-0000 20-23-117-016-0000 20-23-117-016-0000 20-23-117-016-0000 20-23-117-016-0000 20-23-117-016-0000 20-26-117-016-0000 20-26-117-016-0000 20-26-117-016-0000 20-26-117-016-0000 20-26-117-016-0000 20-26-117-016-0000 20-26-117-016-0000 20-26-117-016-0000 20-26-117-016-0000 20-26-117-016-0000 20-26-117-016-0000 20-26-117-016-0000 20-26-117-016-0000 20-26-117-016-0000 20-26-117-016-0000 20-26-117-016-0000 20-26-117-016-0000 20-26-117-016-0000 20-26-117-016-0000 20-26-117-016-0000 20-26-117-016-0000 20-26-117-016-0000 20-26-117-016-0000 20-26-117-016-0000 20-26-117-016-0000 20-26-117-016-0000 20-26-117-016-0000 20-26-117-016-0000 20-26-117-016-0000 20-26-117-016-0000 20-26-117-016-0000 20-26-117-016-0000 20-26-117-016-0000 20-26-117-016-0000 20-26-117-016-0000 20-26-117-016-0000 20-26-117-016-0000 20-26-117-016-0000 20-26-117-016-0000 20-26-117-016-0000 20-26-117-016-0000 20-26-117-016-0000 20-26-117-016-0000 20-26-117-016-0000 20-26-117-016-0000 20-26-117-016-0000 20-26-117-016-0000 20-26-117-016-0000 20-26-117-016-0000 20-26-117-016-0000 20-26-117-016-0000 | 5500 S UNIVERSITY AVE 1429 E 69TH ST 1525 E 66TH PL 1420 E MARQUETTE RD 7152 S ELLIS AVE 1449 E 69TH ST 1408 E 66TH PL 1408 E 66TH PL 14108 E 66TH PL 14108 E 66TH PL 14108 E 66TH PL 14109 E 7TH ST 1414 E MARQUETTE RD 1419 E 66TH PL 14700 S BLACKSTONE AVE 2212 E 71ST ST 1412 E MARQUETTE RD 1916 E 73RD ST 16939 S DORCHESTER AVE 1903 S DORCHESTER AVE 1405 E MARQUETTE RD 1404 E MARQUETTE RD 1404 E MARQUETTE RD 1405 E MARQUETTE RD 1407 E MARQUETTE RD 1408 S DEXEL AVE 1450 E MARQUETTE RD 1408 E MARQUETTE RD 1401 E MARQUETTE RD 1401 E MARQUETTE RD 1402 E MARQUETTE RD 1403 E 50RCHESTER AVE 1404 E MARQUETTE RD 1405 S DORCHESTER AVE 1406 E MARQUETTE RD 1407 E MARQUETTE RD 1408 S ORCHESTER AVE 1408 S ORECHESTER AVE 1409 E MARQUETTE RD 1401 E 66TH PL 16736 S DORCHESTER AVE 1708 E 71ST ST 12000 E 71S | Owned by City | PD 43 RT-4 RM-5 RM-5 RS-3 RT-4 RM-5 PD 984 B3-2 RS-3 RT-4 RM-5 RS-3 B1-3 RM-5 RT-4 RM-5 RT-4 RT-4 RS-3 RM-5 RT-4 RT-4 RS-3 RM-5 RT-4 RT-4 RT-4 RS-3 RM-5 RT-4 RT-4 RT-5 RM-5 RM-5 RT-4 RT-4 RM-5 RM-5 RM-5 RM-5 RM-5 RM-5 RM-5 RM-5 | 5 HYDE PARK 5 SOUTH SHORE 5 WOODLAWN 5 WOODLAWN 5 GREATER GRAND CROSSING 5 SOUTH SHORE 5 WOODLAWN 5 SOUTH SHORE | Verified Verified Verified Verified Unverified | | 9/25/1996 - 4/17/1985 - 6/6/1972 - |
| 20-15-104-008-0000 20-23-413-0114-0000 20-23-1226-021-0000 20-23-220-018-0000 20-26-102-039-0000 20-26-102-039-0000 20-23-214-003-0000 20-23-217-003-0000 20-26-401-019-0000 20-26-401-019-0000 20-26-401-019-0000 20-23-210-017-0000 20-23-217-016-0000 20-23-220-017-0000 20-23-227-034-0000 20-23-227-034-0000 20-23-212-016-0000 20-23-412-009-0000 20-23-412-019-0000 20-23-412-019-0000 20-23-412-019-0000 20-23-412-019-0000 20-23-412-019-0000 20-23-123-010-0000 20-23-121-010-0000 20-23-121-010-0000 20-23-121-010-0000 20-23-121-010-0000 20-23-121-010-0000 20-23-121-010-0000 20-23-121-010-0000 20-23-121-010-0000 20-23-121-010-0000 20-23-121-010-0000 20-23-121-010-0000 20-23-121-010-0000 20-23-121-010-0000 20-23-121-010-0000 20-23-121-010-0000 20-23-121-010-0000 20-23-121-010-0000 20-23-121-010-0000 20-23-121-010-0000 20-23-121-010-0000 20-23-121-010-0000 20-23-121-010-0000 20-23-121-010-0000 20-23-121-010-0000 20-23-121-010-0000 20-23-121-010-0000 20-23-121-010-0000 20-23-121-010-0000 20-23-121-010-0000 20-23-121-010-0000 20-23-121-010-0000 20-23-121-010-0000 20-23-121-010-0000 20-23-121-010-0000 20-23-121-010-0000 20-23-121-010-0000 20-23-121-010-0000 20-23-121-010-0000 20-23-121-010-0000 20-23-121-010-0000 20-23-121-010-0000 20-23-121-010-0000 20-23-121-010-0000 20-23-121-010-0000 20-23-121-010-0000 20-23-121-010-0000 20-23-121-010-0000 20-23-121-010-0000 20-23-121-010-0000 20-23-121-010-0000 20-23-121-010-0000 20-23-121-010-0000 20-23-121-010-0000 20-23-121-010-0000 20-23-121-010-0000 20-23-121-010-0000 20-23-121-010-0000 20-23-121-010-0000 20-23-121-010-0000 20-23-121-010-0000 20-23-121-010-0000 20-23-121-010-0000 20-23-121-010-0000 20-23-121-010-0000 20-23-121-010-0000 20-23-121-010-0000 20-23-121-010-0000 20-23-121-010-0000 20-23-121-010-0000 20-23-121-010-0000 20-23-121-010-0000 20-23-121-010-0000 20-23-121-010-0000 20-23-121-010-0000 20-23-121-010-0000 20-23-121-010-0000 20-23-121-010-0000 20-23-121-010-0000 20-23-121-010-0000 20-23-121-010-0000 | 5500 S UNIVERSITY AVE 1429 E 69TH ST 1525 E 66TH PL 1420 E MARQUETTE RD 7154 S ELLIS AVE 1449 E 69TH ST 1408 E 66TH PL 1410 E 69TH ST 1408 E 66TH PL 1410 E 69TH ST 1408 E 66TH PL 1410 E 77TH ST 1439 E 66TH PL 7700 S BLACKSTONE AVE 2212 E 71ST ST 1491 E 66TH PL 7700 S BLACKSTONE AVE 2212 E 71ST ST 1491 E 67TH RD 1916 E 73RD ST 6939 S DORCHESTER AVE 6933 S DORCHESTER AVE 7105 S WOODLAWN AVE 1450 E MARQUETTE RD 1405 E MARQUETTE RD 1405 E MARQUETTE RD 1404 E MARQUETTE RD 1404 E MARQUETTE RD 1405 E SODRCHESTER AVE 1400 E MARQUETTE RD 1401 E MARQUETTE RD 1402 E MARQUETTE RD 1403 E 66TH PL 6736 S DORCHESTER AVE 1708 E 71ST ST 2200 E 71ST ST 2200 E 71ST ST 2200 E 71ST ST 2200 E 71ST ST 239 S GREENWOOD AVE 1441 E 77TH ST 239 S GREENWOOD AVE 1441 E 77TH ST 1935 S DORCHESTER AVE 6857 S DORCHESTER AVE 6857 S DORCHESTER AVE 6857 S DORCHESTER AVE 6857 S DORCHESTER AVE 1431 E BLACKSTONE AVE 1132 S SOUTH CHICAGO AVE 1433 E 77TH ST 7051 S KIMBARK AVE 6751 S SOUTH CHICAGO AVE | Owned by City | PD 43 RT-4 RM-5 RM-5 RS-3 RT-4 RM-5 PD 984 B3-2 RS-3 RM-5 RT-4 RM-5 RS-3 B1-3 RM-5 RT-4 RT-4 RT-4 RT-4 RT-5 RT-4 RT-4 RT-4 RT-5 RT-4 RT-4 RT-4 RT-5 RM-5 RT-4 RT-4 RT-7 RT-4 RT-8 RT-1 RT-1 RT-1 RT-1 RT-1 RT-1 RT-1 RT-1 | 5 HYDE PARK 5 SOUTH SHORE 5 WOODLAWN 5 WOODLAWN 5 GREATER GRAND CROSSING 5 GREATER GRAND CROSSING 5 SOUTH SHORE 5 WOODLAWN 5 SOUTH SHORE 6 GREATER GRAND CROSSING 6 SOUTH SHORE 6 GREATER GRAND CROSSING 6 SOUTH SHORE 6 SOUTH SHORE 6 GREATER GRAND CROSSING 6 SOUTH SHORE | Verified Verified Verified Partially Verified Unverified | | 9/25/1996 - 4/17/1985 - 6/6/1972 - |
| 20-15-104-008-0000 20-23-413-0114-0000 20-23-1226-021-0000 20-23-220-018-0000 20-26-102-039-0000 20-23-210-0000 20-23-211-00000 20-23-211-00000 20-23-211-00000 20-23-211-00000 20-23-211-00000 20-23-211-00000 20-23-211-00000 20-23-210-0000 20-23-117-016-0000 20-23-117-016-0000 20-23-117-016-0000 20-23-117-016-0000 20-23-117-016-0000 20-23-117-016-0000 20-23-117-016-0000 20-23-117-016-0000 20-23-117-016-0000 20-23-117-016-0000 20-23-117-016-0000 20-23-116-010000 20-23-116-010000 20-23-116-013-0000 20-23-116-013-0000 20-23-116-013-0000 20-23-116-013-0000 20-23-116-013-0000 20-23-116-013-0000 20-23-116-013-0000 20-23-116-010-0000 20-23-116-010-0000 20-23-116-010-0000 20-23-116-010-0000 20-23-116-010-0000 20-23-116-010-0000 20-23-116-010-0000 20-23-116-010-0000 20-23-116-010-0000 20-23-116-010-0000 20-23-116-010-0000 20-23-116-010-0000 20-23-116-010-0000 20-23-116-010-0000 20-23-116-010-0000 20-23-116-010-0000 20-23-116-010-0000 20-23-116-010-0000 20-23-116-010-0000 20-23-116-010-0000 20-23-110-0000 20-23-110-0000 20-23-110-0000 20-23-110-0000 20-23-110-0000 20-23-110-0000 20-23-110-0000 20-23-110-0000 20-23-110-0000 20-23-110-0000 20-23-110-0000 20-23-110-0000 20-23-110-0000 20-23-110-0000 20-23-110-0000 20-23-110-0000 20-23-110-0000 20-23-110-0000 20-23-110-0000 20-23-110-0000 20-23-110-0000 20-23-110-0000 20-23-110-0000 20-23-110-0000 20-23-110-0000 20-23-110-0000 20-23-110-0000 20-23-110-0000 20-23-110-0000 20-23-110-0000 20-23-110-0000 20-23-110-0000 20-23-110-0000 20-23-110-0000 20-23-110-0000 20-23-110-0000 20-23-110-0000 20-23-110-0000 20-23-110-0000 20-23-110-0000 20-23-110-0000 20-23-110-0000 20-23-110-0000 20-23-110-0000 20-23-110-0000 20-23-110-0000 20-23-110-0000 20-23-110-0000 | 5500 S UNIVERSITY AVE 1429 E 69TH ST 1525 E 66TH PL 1420 E MARQUETTE RD 7152 S ELLIS AVE 1449 E 69TH ST 1440 E 69TH ST 1440 E 69TH ST 1431 E 75TH ST 1353 E 75TH ST 1353 E 75TH ST 1414 E MARQUETTE RD 6541 S GREENWOOD AVE 1419 E 66TH PL 7700 S BLACKSTONE AVE 2212 E 71ST ST 1916 E 73RD ST 6939 S DORCHESTER AVE 6933 S DORCHESTER RD 6540 S GREENWOOD AVE 1440 E MARQUETTE RD 1916 E 73RD ST 6939 S DORCHESTER RVE 6933 S DORCHESTER RVE 7105 S WOODLAWN AVE 1450 E MARQUETTE RD 1402 E MARQUETTE RD 1402 E MARQUETTE RD 1403 E 66TH PL 6736 S DORCHESTER AVE 1708 E 71ST ST 1409 E MARQUETTE RD 1401 E MARQUETTE RD 1401 E MARQUETTE RD 1402 E MARQUETTE RD 1403 E 66TH PL 6736 S DORCHESTER AVE 1708 S ODORCHESTER AVE 1708 S ODORCHESTER RVE 1738 S DORCHESTER AVE 1738 S DORCHESTER AVE 1738 S DORCHESTER AVE 1744 S MERRILL AVE 1749 S GREENWOOD AVE 1441 E 77TH ST 16935 S DORCHESTER AVE 1441 E 77TH ST 16935 S DORCHESTER RVE 1431 E MARQUETTE RD 1441 E 77TH ST 16935 S DORCHESTER AVE 1441 S BLACKSTONE AVE 1433 E 77TH ST 1701 S KIMBARK AVE 1671 S SOUTH CHICAGO AVE 1433 E 77TH ST 1701 S KIMBARK AVE 1671 S SOUTH CHICAGO AVE 1640 S S BLACKSTONE AVE | Owned by City | PD 43 RT-4 RM-5 RM-5 RS-3 RT-4 RM-5 PD 984 B3-2 RS-3 RM-5 RT-4 RM-5 RS-3 RM-5 RT-4 RT-4 RS-3 RM-5 RM-5 RM-5 RM-5 RM-5 RM-5 RM-5 RM-5 | 5 HYDE PARK 5 SOUTH SHORE 5 WOODLAWN 5 WOODLAWN 5 GREATER GRAND CROSSING 5 SOUTH SHORE 5 WOODLAWN 5 SOUTH SHORE 5 GREATER GRAND CROSSING 5 SOUTH SHORE 5 SOUTH SHORE 5 GREATER GRAND CROSSING 5 SOUTH SHORE 5 SOUTH SHORE 5 GREATER GRAND CROSSING 5 SOUTH SHORE | Verified Verified Verified Verified Unverified | | 9/25/1996 - 4/17/1985 - 6/6/1972 |
| 20-15-104-008-0000 20-23-413-0114-0000 20-23-1226-021-0000 20-23-220-018-0000 20-26-102-039-0000 20-26-102-039-0000 20-23-414-003-0000 20-23-414-003-0000 20-23-414-003-0000 20-26-401-019-0000 20-26-401-0000 20-23-210-0000 20-23-117-016-0000 20-23-117-016-0000 20-23-117-016-0000 20-23-117-016-0000 20-23-127-034-0000 20-23-127-034-0000 20-23-121-0000 20-23-121-0000 20-23-121-0000 20-23-121-0000 20-23-121-0000 20-23-121-0000 20-23-121-0000 20-23-121-0000 20-23-121-0000 20-23-121-0000 20-23-121-0000 20-23-121-0000 20-23-121-0000 20-23-121-0000 20-23-121-0000 20-23-121-0000 20-23-121-0000 20-23-121-0000 20-23-121-0000 20-23-121-0000 20-23-121-0000 20-23-121-0000 20-23-121-0000 20-23-121-0000 20-23-121-0000 20-23-121-0000 20-23-121-0000 20-23-121-0000 20-23-121-010-0000 20-23-121-010-0000 20-23-121-010-0000 20-23-121-010-0000 20-23-121-010-0000 20-23-121-010-0000 20-23-121-010-0000 20-23-121-010-0000 20-23-121-010-0000 20-23-121-010-0000 20-23-121-010-0000 20-23-121-010-0000 20-23-121-010-0000 20-23-121-010-0000 20-23-121-010-0000 20-23-121-010-0000 20-23-121-010-0000 20-23-121-010-0000 20-23-121-010-0000 20-23-121-010-0000 20-23-121-010-0000 20-23-121-010-0000 20-23-121-010-0000 20-23-121-010-0000 20-23-121-010-0000 20-23-121-010-0000 20-23-121-010-0000 20-23-121-010-0000 20-23-121-010-0000 20-23-121-010-0000 20-23-121-010-0000 20-23-121-010-0000 20-23-121-010-0000 20-23-121-010-0000 20-23-121-010-0000 20-23-121-010-0000 20-23-121-010-0000 20-23-121-010-0000 20-23-121-010-0000 20-23-121-010-0000 20-23-121-010-0000 20-23-121-010-0000 20-23-121-010-0000 20-23-121-010-0000 20-23-121-010-0000 20-23-121-010-0000 20-23-121-010-0000 20-23-121-010-0000 20-23-121-010-0000 20-23-121-010-0000 20-23-121-010-0000 20-23-121-010-0000 20-23-121-010-0000 20-23-121-010-0000 20-23-121-010-0000 20-23-121-010-0000 20-23-121-010-0000 20-23-121-010-0000 20-23-121-010-0000 20-23-121-010-0000 20-23-121-010-0000 20-23-121-010-0000 20-23-121-010-0000 20-23-121-010-0000 20-23-121-010-0000 20-23-121-010-0000 20-23-121-010-0000 20-23-121-010-000 | 5500 S UNIVERSITY AVE 1429 E 69TH ST 1525 E 66TH PL 1420 E MARQUETTE RD 7152 S ELLIS AVE 1449 E 69TH ST 1408 E 66TH PL 1408 E 66TH PL 14108 E 66TH PL 14108 E 66TH PL 14108 E 66TH PL 14109 E 71TH ST 1414 E MARQUETTE RD 1414 E MARQUETTE RD 1414 E MARQUETTE RD 1419 E 66TH PL 1700 S BLACKSTONE AVE 2212 E 71ST ST 1414 E 71ST ST 1415 E MARQUETTE RD 1916 E 73RD ST 16939 S DORCHESTER AVE 1405 E MARQUETTE RD 1405 E MARQUETTE RD 1405 E MARQUETTE RD 1405 E MARQUETTE RD 1406 E 71ST ST 1406 E MARQUETTE RD 1407 E MARQUETTE RD 1408 E 16TH PL 1407 E MARQUETTE RD 1408 E 16TH PL 1408 E MARQUETTE RD 1409 E 71ST ST 12000 E 71ST ST 120 | Owned by City | PD 43 RT-4 RM-5 RM-5 RS-3 RT-4 RM-5 PD 984 B3-2 RS-3 RT-4 RM-5 RS-3 B1-3 RM-5 RT-4 RT-4 RS-3 RT-4 RT-4 RS-3 RM-5 RT-4 RT-4 RS-3 RM-5 RT-4 RT-4 RT-5 RM-5 RM-5 RM-5 RT-4 RT-4 RT-5 RM-5 RM-5 RM-5 RM-5 RM-5 RM-5 RM-5 RM | 5 HYDE PARK 5 SOUTH SHORE 5 WOODLAWN 5 WOODLAWN 5 GREATER GRAND CROSSING 5 GREATER GRAND CROSSING 5 SOUTH SHORE 5 WOODLAWN 5 WOODLAWN 5 WOODLAWN 5 WOODLAWN 5 WOODLAWN 5 WOODLAWN 5 SOUTH SHORE 6 WOODLAWN 6 WOODLAWN 7 WOODLAWN 7 WOODLAWN 8 WOODLAWN 8 WOODLAWN 9 WOODLAWN 10 WOODLAWN | Verified Verified Verified Partially Verified Unverified Verified Verified Unverified | | 9/25/1996 - 4/17/1985 - 6/6/1972 - 11/10/1916 - 11/10/1916 - 5/21/1998 - 7/11/1979 - 3/20/2013 - 10/5/1999 - 8/14/1978 - 10/22/1996 - 8/13/2013 - 9/18/2001 - 9/18/2001 - 10/22/1979 - 6/19/2008 - |
| 20-15-104-008-0000 20-23-413-0114-0000 20-23-413-0114-0000 20-23-226-021-0000 20-26-102-039-0000 20-26-102-039-0000 20-23-214-003-0000 20-23-217-003-0000 20-23-217-003-0000 20-26-401-019-0000 20-26-401-019-0000 20-26-417-005-0000 20-23-220-017-0000 20-23-220-017-0000 20-23-227-034-0000 20-23-225-006-0000 20-23-225-006-0000 20-23-412-009-0000 20-23-412-009-0000 20-23-412-009-0000 20-23-220-010-0000 20-23-220-010-0000 20-23-220-010-0000 20-23-220-010-0000 20-23-220-010-0000 20-23-220-010-0000 20-23-220-010-0000 20-23-220-010-0000 20-23-220-010-0000 20-23-220-010-0000 20-23-220-010-0000 20-23-220-010-0000 20-23-220-010-0000 20-23-220-010-0000 20-23-220-010-0000 20-23-220-010-0000 20-23-220-010-0000 20-23-220-010-0000 20-23-220-010-0000 20-23-220-010-0000 20-24-12-019-0000 20-25-208-23-0000 20-26-421-006-0000 20-26-421-006-0000 20-26-421-006-0000 20-26-421-006-0000 20-26-421-001-0000 20-26-421-001-0000 20-26-421-001-0000 20-26-421-001-0000 20-26-421-001-0000 20-26-421-001-0000 20-26-421-001-0000 20-26-421-001-0000 20-26-421-001-0000 20-23-204-001-0000 20-23-204-001-0000 20-23-204-001-0000 20-23-204-001-0000 20-23-204-001-0000 20-23-204-001-0000 20-23-204-001-0000 20-23-204-001-0000 20-23-204-001-0000 20-23-204-001-0000 20-23-204-001-0000 20-23-204-001-0000 20-23-204-001-0000 20-23-204-001-0000 20-23-204-001-0000 20-23-204-001-0000 20-23-204-001-0000 20-23-204-001-0000 20-23-204-001-0000 20-23-204-001-0000 20-23-204-001-0000 20-23-204-001-0000 20-23-204-001-0000 20-23-204-001-0000 20-23-204-001-0000 20-23-204-001-0000 20-23-204-001-0000 20-23-204-001-0000 20-23-204-001-0000 20-23-204-001-0000 20-23-204-001-0000 20-23-204-001-0000 20-23-204-001-0000 20-23-204-001-0000 20-23-204-001-0000 20-23-204-001-0000 20-23-204-001-0000 20-23-204-001-0000 20-23-204-001-0000 20-23-204-001-0000 20-23-204-001-0000 20-23-204-001-0000 20-23-204-001-0000 20-23-204-001-0000 20-23-204-001-0000 20-23-204-001-0000 | 5500 S UNIVERSITY AVE 1429 E 69TH ST 1525 E 66TH PL 1420 E MARQUETTE RD 7152 S ELLIS AVE 1449 E 69TH ST 1408 E 69TH ST 1408 E 66TH PL 1410 E 75TH ST 1439 E 77TH ST 1439 E 66TH PL 7700 S BLACKSTONE AVE 2212 E 71ST ST 1439 E 73RD ST 6939 S DORCHESTER AVE 6933 S DORCHESTER AVE 7105 S WOODLAWN AVE 1450 E MARQUETTE RD 1405 E MARQUETTE RD 1404 E MARQUETTE RD 1403 E 66TH PL 6736 S DORCHESTER AVE 1404 E MARQUETTE RD 1403 E 66TH PL 6736 S DORCHESTER AVE 1408 E 71ST ST 2200 E | Owned by City | PD 43 RT-4 RM-5 RM-5 RS-3 RT-4 RM-5 RS-3 RT-4 RM-5 RS-3 RT-4 RM-5 RT-4 RM-5 RS-3 RM-5 RT-4 RT-4 RT-4 RT-4 RT-5 RT-4 RT-4 RT-4 RT-5 RT-4 RT-4 RT-7 RT-4 RT-8 RT-8 RT-9 RT-1 RT-1 RT-1 RT-1 RT-1 RT-1 RT-1 RT-1 | 5 HYDE PARK 5 SOUTH SHORE 5 WOODLAWN 5 WOODLAWN 5 GREATER GRAND CROSSING 5 GREATER GRAND CROSSING 5 SOUTH SHORE 5 WOODLAWN 5 SOUTH SHORE 5 WOODLAWN 6 WOODLAWN 7 SOUTH SHORE 7 SOUTH SHORE 8 SOUTH SHORE 9 SOUTH SHORE 10 SOUTH SHORE | Verified Verified Verified Partially Verified Unverified Verified Unverified Verified Verified Verified Verified Verified Verified Unverified Unverified Unverified Verified Verified Verified Verified Verified Verified Verified Verified | | 9/25/1996 - 4/17/1985 - 6/6/1972 |
| 20-15-104-008-0000 20-23-413-0114-0000 20-23-126-021-0000 20-23-226-021-0000 20-23-220-018-0000 20-26-102-039-0000 20-23-214-003-0000 20-23-414-003-0000 20-23-217-003-0000 20-26-401-019-0000 20-23-2100-0000 20-23-117-016-0000 20-23-117-016-0000 20-23-117-016-0000 20-23-117-016-0000 20-23-117-016-0000 20-23-117-016-0000 20-23-117-016-0000 20-23-117-016-0000 20-23-117-016-0000 20-23-117-016-0000 20-23-117-016-0000 20-23-117-016-0000 20-23-116-010000 20-23-116-010000 20-23-116-013-0000 20-23-116-013-0000 20-23-116-013-0000 20-23-122-006-0000 20-23-122-006-0000 20-23-122-006-0000 20-23-122-006-0000 20-23-122-006-0000 20-23-122-006-0000 20-23-122-006-0000 20-23-122-006-0000 20-23-121-010-0000 20-23-121-010-0000 20-23-121-010-0000 20-23-121-010-0000 20-23-121-010-0000 20-23-121-010-0000 20-23-121-010-0000 20-23-121-010-0000 20-23-121-010-0000 20-23-121-010-0000 20-23-121-010-0000 20-23-121-010-0000 20-23-121-010-0000 20-23-121-010-0000 20-23-121-010-0000 20-23-121-010-0000 20-23-120-010-0000 20-23-120-010-0000 20-23-120-010-0000 20-23-120-010-0000 20-23-120-010-0000 20-23-120-010-0000 20-23-120-010-0000 20-23-120-010-0000 20-23-120-010-0000 20-23-120-010-0000 20-23-120-010-0000 20-23-120-010-0000 20-23-120-010-0000 20-23-120-010-0000 20-23-120-010-0000 20-23-120-010-0000 20-23-120-010-0000 20-23-120-010-0000 20-23-120-010-0000 20-23-120-010-0000 20-23-120-010-0000 20-23-120-010-0000 20-23-120-010-0000 20-23-120-010-0000 20-23-120-010-0000 20-23-120-010-0000 20-23-120-010-0000 20-23-120-010-0000 20-23-120-010-0000 20-23-120-010-0000 20-23-120-010-0000 20-23-120-010-0000 20-23-120-010-0000 20-23-120-010-0000 20-23-120-010-0000 20-23-120-010-0000 20-23-120-010-0000 20-23-120-010-0000 20-23-120-010-0000 20-23-120-010-0000 20-23-120-010-0000 20-23-120-010-0000 20-23-120-010-0000 20-23-120-010-0000 20-23-120-010-0000 20-23-120-010-0000 20-23-120-010-0000 20-23-120-010-0000 20-23-120-010-0000 20-23-120-010-0000 20-23-120-010-0000 20-23-120-010-0000 20-23-120-010-0000 20-23-120-010-0000 20-23-120-010-0000 20-23-120-010-0000 | 5500 S UNIVERSITY AVE 1429 E 69TH ST 1525 E 66TH PL 1420 E MARQUETTE RD 7152 S ELLIS AVE 1449 E 69TH ST 1449 E 69TH ST 1449 E 69TH ST 1449 E 69TH ST 1430 E 75TH ST 1353 E 75TH ST 1353 E 75TH ST 1414 E MARQUETTE RD 6541 S GREENWOOD AVE 1419 E 66TH PL 7700 S BLACKSTONE AVE 2212 E 71ST ST 1916 E 73RD ST 6939 S DORCHESTER AVE 6933 S DORCHESTER AVE 7105 S WOODLAWN AVE 1450 E MARQUETTE RD 1401 E MARQUETTE RD 1402 E MARQUETTE RD 1403 E 67TH PL 7700 S BLACKSTONE AVE 2715 S WOODLAWN AVE 1450 E MARQUETTE RD 1401 E MARQUETTE RD 1402 E MARQUETTE RD 1403 E FORCHESTER AVE 7105 S WOODLAWN AVE 1404 E MARQUETTE RD 1404 E MARQUETTE RD 1404 E MARQUETTE RD 1403 E F1ST ST 2200 E 71ST ST 2200 E 71ST ST 239 S GREENWOOD AVE 1441 E 77TH ST 16935 S DORCHESTER AVE 7349 S GREENWOOD AVE 1441 E 77TH ST 16935 S DORCHESTER AVE 1521 E MARQUETTE RD 1431 E 77TH ST 16935 S DORCHESTER AVE 1431 E SHACKSTONE AVE 1532 I E MARQUETTE RD 1433 E 77TH ST 7611 S SOUTH CHICAGO AVE 1433 E 77TH ST 7613 S SOUTH CHICAGO AVE 1433 E 77TH ST 7613 S SOUTH CHICAGO AVE 16405 S BLACKSTONE AVE 16828 S STONY ISLAND AVE 16935 S DORCHESTER AVE 2445 S GREENWOOD AVE | Owned by City | PD 43 RT-4 RM-5 RM-5 RS-3 RT-4 RM-5 PD 984 B3-2 RS-3 RM-5 RT-4 RM-5 RS-3 B1-3 RM-5 RT-4 RT-4 RS-3 RM-5 RT-4 RT-4 RS-3 RM-5 RT-4 RT-4 RT-4 RS-3 RM-5 RT-4 RT-4 RT-5 RM-5 RM-5 RM-5 RM-5 RM-5 RM-5 RM-5 RM | 5 HYDE PARK 5 SOUTH SHORE 5 WOODLAWN 5 WOODLAWN 5 GREATER GRAND CROSSING 5 SOUTH SHORE 5 WOODLAWN 5 SOUTH SHORE 5 WOODLAWN 5 SOUTH SHORE 5 SOUTH SHORE 5 WOODLAWN 5 WOODLAWN 5 WOODLAWN 5 SOUTH SHORE 5 WOODLAWN 5 WOODLAWN 6 WOODLAWN 6 WOODLAWN 7 WOODLAWN 7 WOODLAWN 8 WOODLAWN 8 WOODLAWN 9 WOODLAWN 9 WOODLAWN 10 SOUTH SHORE 10 SOUTH | Verified Verified Verified Verified Unverified Verified Verified Verified Verified Unverified Unverified Unverified Unverified Unverified Verified Verified Unverified | | 9/25/1996 - 4/17/1985 - 6/6/1972 - 11/10/1916 - 11/10/1916 - 5/21/1998 - 7/11/1979 - 3/20/2013 - 10/5/1999 - 8/14/1978 - 10/22/1996 - 8/13/2013 - |
| 20-15-104-008-0000 20-23-413-0114-0000 20-23-1226-021-0000 20-23-220-018-0000 20-26-102-039-0000 20-26-102-039-0000 20-23-214-003-0000 20-23-217-03-0000 20-23-217-03-0000 20-26-401-019-0000 20-26-401-019-0000 20-23-210-017-0000 20-23-217-016-0000 20-23-217-016-0000 20-23-217-016-0000 20-23-217-016-0000 20-23-117-016-0000 20-23-117-016-0000 20-23-117-016-0000 20-23-117-016-0000 20-23-117-016-0000 20-23-117-016-0000 20-23-121-0000 20-23-121-00000 20-23-121-0000 20-23-121-0000 20-23-121-0000 20-23-121-0000 20-23-121-0000 20-23-121-0000 20-23-121-0000 20-23-121-0000 20-23-121-0000 20-23-121-0000 20-23-121-0000 20-23-121-0000 20-23-121-0000 20-23-121-0000 20-23-121-0000 20-23-121-0000 20-23-121-0000 20-23-121-0000 20-23-121-0000 20-23-121-0000 20-23-121-0000 20-23-121-0000 20-23-121-0000 20-23-121-0000 20-23-121-0000 20-23-121-0000 20-23-121-0000 20-23-121-0000 20-23-121-0000 20-23-121-0000 20-23-121-0000 20-23-121-0000 20-23-121-0000 20-23-121-00000 20-23-121-0000 20-23-121-00000 20-23-121-00000 20-23-121-00000 20-23-121-00000 20-23-121-00000 20-23-121-00000 20-23-121-000000 20-23-121-010000 20-23-121-010000 20-23-121-010000 20-23-121-010000 20-23-121-010000 20-23-121-010000 20-23-121-010000 20-23-121-010000 20-23-121-010000 20-23-121-010000 20-23-121-010000 20-23-121-010000 20-23-121-010000 | 5500 S UNIVERSITY AVE 1429 E 69TH ST 1525 E 66TH PL 1420 E MARQUETTE RD 7152 S ELLIS AVE 1449 E 69TH ST 1408 E 66TH PL 1410 E 69TH ST 1408 E 66TH PL 1410 E 69TH ST 1408 E 66TH PL 1310 E 75TH ST 1431 E 77TH ST 1414 E MARQUETTE RD 6541 S GREENWOOD AVE 1439 E 77TH ST 1414 E MARQUETTE RD 1916 E 73RD ST 6939 S DORCHESTER AVE 1933 S DORCHESTER AVE 1450 E MARQUETTE RD 1916 E 73RD ST 6939 S DORCHESTER AVE 1450 E MARQUETTE RD 1405 E MARQUETTE RD 1405 E MARQUETTE RD 1405 E MARQUETTE RD 1406 E MARQUETTE RD 1407 E MARQUETTE RD 1408 E 50REVEL AVE 1440 E MARQUETTE RD 1408 E 66TH PL 6736 S DORCHESTER AVE 1408 E MARQUETTE RD 1408 E 66TH PL 6736 S DORCHESTER AVE 1408 E 71ST ST 12000 E 71ST ST 12001 E 71ST ST 12003 S DORCHESTER AVE 1441 E 77TH ST 16935 S DORCHESTER AVE 1451 S BLACKSTONE AVE 1521 E MARQUETTE RD 1778 S BLACKSTONE AVE 1433 E 77TH ST 16935 S DORCHESTER AVE 1433 E 77TH ST 15015 S KIMBARK AVE 1671 S SOUTH CHICAGO AVE 1649 S BLACKSTONE AVE 1648 S S GREENWOOD AVE 1648 S S STONY ISLAND AVE 16828 S STONY ISLAND AVE 16828 S STONY ISLAND AVE 1643 S PASTON AVE 1443 E 77TH ST | Owned by City | PD 43 RT-4 RM-5 RM-5 RS-3 RT-4 RM-5 PD 984 B3-2 RS-3 RM-5 RT-4 RM-5 RS-3 B1-3 RM-5 RT-4 RT-4 RT-4 RS-3 RM-5 RT-4 RT-4 RT-4 RS-3 RM-5 RT-4 RT-4 RT-4 RS-3 RM-5 RM-5 RM-5 RM-5 RM-5 RM-5 RM-5 RM-5 | 5 HYDE PARK 5 SOUTH SHORE 5 WOODLAWN 5 WOODLAWN 5 GREATER GRAND CROSSING 5 GREATER GRAND CROSSING 5 SOUTH SHORE 5 WOODLAWN 5 SOUTH SHORE 5 SOUTH SHORE 5 WOODLAWN 5 WOODLAWN 5 WOODLAWN 5 SOUTH SHORE 6 SOUTH SHORE 6 SOUTH SHORE 7 WOODLAWN 7 WOODLAWN 8 WOODLAWN 8 WOODLAWN 9 WOODLAWN 9 WOODLAWN 10 WOODLAWN 11 SHORE 10 SOUTH SHORE 1 | Verified Verified Verified Verified Unverified Verified Verified Verified Verified Verified Unverified Unverified Unverified Unverified Unverified Unverified Unverified Verified Verified Verified Unverified Unverified Unverified Unverified Unverified Unverified Unverified Unverified Unverified Verified Verified Verified | | 9/25/1996 - 4/17/1985 - 6/6/1972 - 11/10/1916 - 11/10/1916 - 5/21/1998 - 7/11/1979 - 3/20/2013 - 10/5/1999 - 8/14/1978 - 10/22/1996 - 8/13/2013 - 9/18/2001 - 9/18/2001 - 10/22/1979 - 6/19/2008 - |
| 20-15-104-008-0000 20-23-413-0114-0000 20-23-126-021-0000 20-23-226-021-0000 20-23-220-018-0000 20-26-102-039-0000 20-23-214-003-0000 20-23-414-003-0000 20-23-217-003-0000 20-26-401-019-0000 20-23-2100-0000 20-23-117-016-0000 20-23-117-016-0000 20-23-117-016-0000 20-23-117-016-0000 20-23-117-016-0000 20-23-117-016-0000 20-23-117-016-0000 20-23-117-016-0000 20-23-117-016-0000 20-23-117-016-0000 20-23-117-016-0000 20-23-117-016-0000 20-23-116-010000 20-23-116-010000 20-23-116-013-0000 20-23-116-013-0000 20-23-116-013-0000 20-23-122-006-0000 20-23-122-006-0000 20-23-122-006-0000 20-23-122-006-0000 20-23-122-006-0000 20-23-122-006-0000 20-23-122-006-0000 20-23-122-006-0000 20-23-121-010-0000 20-23-121-010-0000 20-23-121-010-0000 20-23-121-010-0000 20-23-121-010-0000 20-23-121-010-0000 20-23-121-010-0000 20-23-121-010-0000 20-23-121-010-0000 20-23-121-010-0000 20-23-121-010-0000 20-23-121-010-0000 20-23-121-010-0000 20-23-121-010-0000 20-23-121-010-0000 20-23-121-010-0000 20-23-120-010-0000 20-23-120-010-0000 20-23-120-010-0000 20-23-120-010-0000 20-23-120-010-0000 20-23-120-010-0000 20-23-120-010-0000 20-23-120-010-0000 20-23-120-010-0000 20-23-120-010-0000 20-23-120-010-0000 20-23-120-010-0000 20-23-120-010-0000 20-23-120-010-0000 20-23-120-010-0000 20-23-120-010-0000 20-23-120-010-0000 20-23-120-010-0000 20-23-120-010-0000 20-23-120-010-0000 20-23-120-010-0000 20-23-120-010-0000 20-23-120-010-0000 20-23-120-010-0000 20-23-120-010-0000 20-23-120-010-0000 20-23-120-010-0000 20-23-120-010-0000 20-23-120-010-0000 20-23-120-010-0000 20-23-120-010-0000 20-23-120-010-0000 20-23-120-010-0000 20-23-120-010-0000 20-23-120-010-0000 20-23-120-010-0000 20-23-120-010-0000 20-23-120-010-0000 20-23-120-010-0000 20-23-120-010-0000 20-23-120-010-0000 20-23-120-010-0000 20-23-120-010-0000 20-23-120-010-0000 20-23-120-010-0000 20-23-120-010-0000 20-23-120-010-0000 20-23-120-010-0000 20-23-120-010-0000 20-23-120-010-0000 20-23-120-010-0000 20-23-120-010-0000 20-23-120-010-0000 20-23-120-010-0000 20-23-120-010-0000 20-23-120-010-0000 | 5500 S UNIVERSITY AVE 1429 E 69TH ST 1525 E 66TH PL 1420 E MARQUETTE RD 7152 S ELLIS AVE 1449 E 69TH ST 1449 E 69TH ST 1449 E 69TH ST 1449 E 69TH ST 1430 E 75TH ST 1353 E 75TH ST 1353 E 75TH ST 1414 E MARQUETTE RD 6541 S GREENWOOD AVE 1419 E 66TH PL 7700 S BLACKSTONE AVE 2212 E 71ST ST 1916 E 73RD ST 6939 S DORCHESTER AVE 6933 S DORCHESTER AVE 7105 S WOODLAWN AVE 1450 E MARQUETTE RD 1401 E MARQUETTE RD 1402 E MARQUETTE RD 1403 E 67TH PL 7700 S BLACKSTONE AVE 2715 S WOODLAWN AVE 1450 E MARQUETTE RD 1401 E MARQUETTE RD 1402 E MARQUETTE RD 1403 E FORCHESTER AVE 7105 S WOODLAWN AVE 1404 E MARQUETTE RD 1404 E MARQUETTE RD 1404 E MARQUETTE RD 1403 E F1ST ST 2200 E 71ST ST 2200 E 71ST ST 239 S GREENWOOD AVE 1441 E 77TH ST 16935 S DORCHESTER AVE 7349 S GREENWOOD AVE 1441 E 77TH ST 16935 S DORCHESTER AVE 1521 E MARQUETTE RD 1431 E 77TH ST 16935 S DORCHESTER AVE 1431 E SHACKSTONE AVE 1532 I E MARQUETTE RD 1433 E 77TH ST 7611 S SOUTH CHICAGO AVE 1433 E 77TH ST 7613 S SOUTH CHICAGO AVE 1433 E 77TH ST 7613 S SOUTH CHICAGO AVE 16405 S BLACKSTONE AVE 16828 S STONY ISLAND AVE 16935 S DORCHESTER AVE 2445 S GREENWOOD AVE | Owned by City | PD 43 RT-4 RM-5 RM-5 RS-3 RT-4 RM-5 PD 984 B3-2 RS-3 RM-5 RT-4 RM-5 RS-3 B1-3 RM-5 RT-4 RT-4 RS-3 RM-5 RT-4 RT-4 RS-3 RM-5 RT-4 RT-4 RT-4 RS-3 RM-5 RT-4 RT-4 RT-5 RM-5 RM-5 RM-5 RM-5 RM-5 RM-5 RM-5 RM | 5 HYDE PARK 5 SOUTH SHORE 5 WOODLAWN 5 WOODLAWN 5 GREATER GRAND CROSSING 5 SOUTH SHORE 5 WOODLAWN 5 SOUTH SHORE 5 WOODLAWN 5 SOUTH SHORE 5 SOU | Verified Verified Verified Verified Unverified Verified Verified Verified Verified Unverified Unverified Unverified Unverified Unverified Verified Verified Unverified | | 9/25/1996 - 4/17/1985 - 6/6/1972 - 11/10/1916 - 11/10/1916 - 5/21/1998 - 7/11/1979 - 3/20/2013 - 10/5/1999 - 8/14/1978 - 10/22/1996 - 8/13/2013 - 9/18/2001 - 9/18/2001 - 10/22/1979 - 6/19/2008 - |

| 20.25.200.040.0000 | 4220 F 72ND CT | Ownered how City | | DC 2 | E CREATER CRAND CROSSING | Unverified | |
|------------------------------------------|-----------------------------------------------|--------------------------------|---|--------------|------------------------------------------------------|------------------------------------------|--------------|
| 20-26-208-010-0000 20-26-216-001-0000 | 1229 E 72ND ST 7343 S WOODLAWN AVE | Owned by City Owned by City | - | RS-3 M1-2 | 5 GREATER GRAND CROSSING 5 GREATER GRAND CROSSING | Unverified | - |
| 20-23-415-001-0000 | 1501 E 69TH ST | Owned by City | - | RT-4 | 5 SOUTH SHORE | Unverified | |
| 20-23-225-018-0000 | 1448 E 66TH PL | Owned by City | - | RM-5 | 5 WOODLAWN | Unverified | - |
| 20-23-217-018-0000 | 6402 S STONY ISLAND AVE | Owned by City | - | B3-5 | 5 WOODLAWN | Verified | 7/29/1999 - |
| 20-26-104-024-0000 | 7106 S GREENWOOD AVE | Owned by City | - | RS-3 | 5 GREATER GRAND CROSSING | Unverified | |
| 20-26-104-022-0000 | 7157 S DOBSON AVE | Owned by City | - | RS-3 | 5 GREATER GRAND CROSSING | Unverified | - |
| 20-11-329-017-0000 | 5459 S ELLIS AVE | Owned by City | - | RT-4 | 5 HYDE PARK | Unverified | - |
| 20-23-411-018-0000 | 6943 S KIMBARK AVE | Owned by City | - | RS-3 | 5 GREATER GRAND CROSSING | Partially Verified | - |
| 20-23-219-011-0000 | 1549 E 65TH ST | Owned by City | - | B3-5 | 5 WOODLAWN | Partially Verified | - |
| 20-26-414-009-0000 | 7617 S DANTE AVE | Owned by City | - | RS-3 | 5 SOUTH SHORE | Unverified | - |
| 20-23-226-014-0000 | 1512 E 66TH PL | Owned by City | - | RM-5 | 5 WOODLAWN | Partially Verified | - |
| 20-26-412-008-0000 | 7647 S SOUTH CHICAGO AVE | Owned by City | - | C1-2 | 5 SOUTH SHORE | Unverified | - |
| 20-23-226-016-0000 20-23-412-025-0000 | 1516 E 66TH PL 6953 S DORCHESTER AVE | Owned by City Owned by City | - | RM-5 RT-4 | 5 WOODLAWN 5 SOUTH SHORE | Partially Verified Partially Verified | - |
| 20-24-325-039-0000 | 7047 S EAST END AVE | Owned by City | | B3-2 | 5 SOUTH SHORE | Partially Verified | |
| 20-24-323-039-0000 | 7119 S UNIVERSITY AVE | Owned by City | | RS-3 | 5 GREATER GRAND CROSSING | Unverified | |
| 20-23-420-004-0000 | 7008 S KIMBARK AVE | Owned by City | _ | RS-3 | 5 GREATER GRAND CROSSING | Partially Verified | _ |
| 20-26-423-013-0000 | 7760 S STONY ISLAND AVE | Owned by City | _ | C2-2 | 5 SOUTH SHORE | Partially Verified | _ |
| 20-23-225-007-0000 | 1426 E MARQUETTE RD | Owned by City | - | RM-5 | 5 WOODLAWN | Partially Verified | _ |
| 20-23-411-021-0000 | 6949 S KIMBARK AVE | Owned by City | - | RS-3 | 5 GREATER GRAND CROSSING | Partially Verified | _ |
| 20-26-413-029-0000 | 7656 S DANTE AVE | Owned by City | - | RS-3 | 5 SOUTH SHORE | Unverified | |
| 20-26-216-002-0000 | 7329 S WOODLAWN AVE | Owned by City | - | M1-2 | 5 GREATER GRAND CROSSING | Unverified | - |
| 20-23-412-027-0000 | 6746 S DORCHESTER AVE | Owned by City | - | RT-4 | 5 SOUTH SHORE | Partially Verified | - |
| 20-23-121-022-0000 | 6602 S DREXEL AVE | Owned by City | - | RT-4 | 5 WOODLAWN | Partially Verified | - |
| 20-26-122-025-0000 | 7306 S WOODLAWN AVE | Owned by City | - | RS-3 | 5 GREATER GRAND CROSSING | Unverified | - |
| 20-23-412-028-0000 | 6748 S DORCHESTER AVE | Owned by City | - | RT-4 | 5 SOUTH SHORE | Partially Verified | - |
| 20-26-122-034-0000 | 7332 S WOODLAWN AVE | Owned by City | - | RS-3 | 5 GREATER GRAND CROSSING | Partially Verified | - |
| 20-26-414-031-0000 | 7630 S BLACKSTONE AVE | Owned by City | - | RS-3 | 5 SOUTH SHORE | Unverified | - |
| 20-23-225-011-0000 | 1422 E 66TH PL 1509 E 67TH PL | Owned by City | - | RM-5 | 5 WOODLAWN | Unverified | - |
| 20-23-405-002-0000 20-26-208-002-0000 | 1205 E 72ND ST | Owned by City Owned by City | - | RM-5 RS-3 | 5 SOUTH SHORE 5 GREATER GRAND CROSSING | Partially Verified Unverified | - |
| 20-26-412-007-0000 | 7643 S SOUTH CHICAGO AVE | Owned by City | - | C1-2 | 5 SOUTH SHORE | Unverified | - |
| 20-26-414-027-0000 | 7616 S BLACKSTONE AVE | Owned by City | - | RS-3 | 5 SOUTH SHORE | Unverified | |
| 20-26-122-027-0000 | 7310 S WOODLAWN AVE | Owned by City | _ | RS-3 | 5 GREATER GRAND CROSSING | Unverified | |
| 20-26-413-027-0000 | 7650 S DANTE AVE | Owned by City | _ | RS-3 | 5 SOUTH SHORE | Partially Verified | _ |
| 20-26-414-025-0000 | 1442 E 77TH ST | Owned by City | - | RS-3 | 5 SOUTH SHORE | Partially Verified | _ |
| 20-23-411-017-0000 | 6941 S KIMBARK AVE | Owned by City | - | RS-3 | 5 GREATER GRAND CROSSING | Partially Verified | _ |
| 20-26-101-029-0000 | 7138 S INGLESIDE AVE | Owned by City | - | RS-3 | 5 GREATER GRAND CROSSING | Unverified | - |
| 20-23-409-042-0000 | 7052 S WOODLAWN AVE | Owned by City | - | RS-3 | 5 GREATER GRAND CROSSING | Unverified | |
| 20-25-109-005-0000 | 7121 S EUCLID AVE | Owned by City | - | RT-4 | 5 SOUTH SHORE | Partially Verified | |
| 20-26-200-009-0000 | 1223 E 71ST ST | Owned by City | - | RS-3 | 5 GREATER GRAND CROSSING | Unverified | - |
| 20-23-226-018-0000 | 1518 E 66TH PL | Owned by City | - | RM-5 | 5 WOODLAWN | Partially Verified | - |
| 20-25-122-008-0000 | 1953 E 72ND PL | Owned by City | - | RT-4 | 5 SOUTH SHORE | Partially Verified | - |
| 20-23-419-031-0000 | 7044 S KIMBARK AVE | Owned by City | - | RS-3 | 5 GREATER GRAND CROSSING | Partially Verified | - |
| 20-23-412-029-0000 | 6748 S DORCHESTER AVE | Owned by City | - | RT-4 | 5 SOUTH SHORE | Partially Verified | - |
| 20-23-226-015-0000 | 1514 E 66TH PL | Owned by City | - | RM-5 | 5 WOODLAWN | Partially Verified | - |
| 20-23-423-025-0000 | 7020 S HARPER AVE | Owned by City | - | RT-4 | 5 SOUTH SHORE | Unverified | - |
| 20-21-130-016-0000 | 426 W MARQUETTE RD | Owned by City | - | RT-4 RS-3 | 6 ENGLEWOOD | Unverified | - |
| 20-20-231-014-0000 20-20-231-013-0000 | 6639 S GREEN ST 6637 S GREEN ST | Owned by City Owned by City | - | RS-3 | 6 ENGLEWOOD 6 ENGLEWOOD | Unverified Unverified | - |
| 20-21-128-003-0000 | 6639 S PARNELL AVE | Owned by City | | RT-4 | 6 ENGLEWOOD | Unverified | |
| 20-21-128-003-0000 | 6625 S UNION AVE | Owned by City | - | RT-4 | 6 ENGLEWOOD | Unverified | |
| 20-21-125-015-0000 | 6602 S LOWE AVE | Owned by City | _ | RT-4 | 6 ENGLEWOOD | Unverified | |
| 20-20-221-018-0000 | 6543 S SANGAMON ST | Owned by City | _ | RS-3 | 6 ENGLEWOOD | Unverified | _ |
| 20-20-220-004-0000 | 6509 S MORGAN ST | Owned by City | - | RS-3 | 6 ENGLEWOOD | Unverified | _ |
| 20-21-420-028-0000 | 318 W 71ST ST | Owned by City | - | RT-4 | 6 GREATER GRAND CROSSING | Verified | 5/14/2002 - |
| 20-20-413-023-0000 | 914 W 69TH ST | Owned by City | - | RS-3 | 6 ENGLEWOOD | Unverified | |
| 20-21-126-035-0000 | 6652 S PARNELL AVE | Owned by City | - | RT-4 | 6 ENGLEWOOD | Partially Verified | |
| 20-21-127-036-0000 | 6640 S NORMAL BLVD | Owned by City | - | RT-4 | 6 ENGLEWOOD | Partially Verified | |
| 20-21-125-014-0000 | 6600 S LOWE AVE | Owned by City | - | RT-4 | 6 ENGLEWOOD | Partially Verified | - |
| 20-28-106-001-0000 | 7101 S NORMAL BLVD | Owned by City | - | RT-4 | 6 ENGLEWOOD | Verified | 2/22/1996 - |
| 20-22-306-041-0000 | 30 E 69TH ST | Owned by City | - | RS-3 | 6 GREATER GRAND CROSSING | Verified | 5/14/1976 - |
| 20-29-207-005-0000 | 821 W 71ST ST | Owned by City | - | B1-2 | 6 ENGLEWOOD | Unverified | - |
| 20-28-218-005-0000 | 7317 S PRINCETON AVE | Owned by City | - | RT-4 | 6 GREATER GRAND CROSSING | Unverified | - |
| 20-28-218-028-0000 | 7354 S YALE AVE | Owned by City | - | RT-4 | 6 GREATER GRAND CROSSING | Unverified | - |
| 20-27-214-002-0000 | 7203 S LANGLEY AVE | Owned by City | - | RS-3 | 6 GREATER GRAND CROSSING | Unverified | - |
| 20-28-208-022-0000 20-28-209-009-0000 | 7226 S HARVARD AVE 7233 S HARVARD AVE | Owned by City Owned by City | - | RT-4 RM-5 | 6 GREATER GRAND CROSSING 6 GREATER GRAND CROSSING | Unverified Unverified | - |
| 20-28-209-025-0000 | 7250 S PRINCETON AVE | Owned by City | | RT-4 | 6 GREATER GRAND CROSSING | Unverified | |
| 20-28-211-020-0000 | 7224 S WENTWORTH AVE | Owned by City | | C1-2 | 6 GREATER GRAND CROSSING | Unverified | |
| 20-21-324-027-0000 | 7020 S WALLACE ST | Owned by City | _ | RS-3 | 6 ENGLEWOOD | Unverified | - |
| 20-20-320-034-0000 | 6934 S ADA ST | Owned by City | - | RS-3 | 6 WEST ENGLEWOOD | Unverified | - |
| 20-20-321-034-0000 | 6928 S THROOP ST | Owned by City | - | RS-3 | 6 WEST ENGLEWOOD | Unverified | |
| 20-21-308-019-0000 | 6814 S LOWE AVE | Owned by City | - | RT-4 | 6 ENGLEWOOD | Unverified | |
| 20-20-329-018-0000 | 1324 W 71ST ST | Owned by City | - | RS-3 | 6 WEST ENGLEWOOD | Unverified | - |
| 20-21-400-002-0000 | 6705 S STEWART AVE | Owned by City | - | RT-4 | 6 ENGLEWOOD | Unverified | - |
| 20-21-301-016-0000 | 6755 S EMERALD AVE | Owned by City | - | RT-4 | 6 ENGLEWOOD | Unverified | - |
| 20-20-406-025-0000 | 6708 S GREEN ST | Owned by City | - | RS-3 | 6 ENGLEWOOD | Unverified | - |
| 20-20-406-043-0000 | 6725 S PEORIA ST | Owned by City | - | RS-3 | 6 ENGLEWOOD | Unverified | - |
| 20-20-411-020-0000 | 6851 S CARPENTER ST | Owned by City | - | RS-3 | 6 ENGLEWOOD | Unverified | - |
| 20-21-304-011-0000 | 6745 S PARNELL AVE | Owned by City | - | RT-4 | 6 ENGLEWOOD | Unverified | - |
| 20-21-420-032-0000 | 7036 S PRINCETON AVE | Owned by City | - | RT-4 | 6 GREATER GRAND CROSSING | Unverified | - |
| 20-20-414-002-0000 | 6805 S PEORIA ST | Owned by City | - | RS-3 | 6 ENGLEWOOD | Unverified | - |
| 20-22-414-022-0000 20-27-215-034-0000 | 6910 S VERNON AVE 7246 S COTTAGE GROVE AVE | Owned by City Owned by City | - | B3-1 C1-2 | 6 GREATER GRAND CROSSING 6 GREATER GRAND CROSSING | Unverified Unverified | - |
| 20-27-215-034-0000 | 7014 S VINCENNES AVE | Owned by City | - | B1-1 | 6 GREATER GRAND CROSSING | Unverified | - - |
| 20-27-404-001-0000 | 601 E 75TH ST | Owned by City | _ | B1-1 | 6 GREATER GRAND CROSSING | Unverified | - |
| 20-20-419-008-0000 | 1009 W 69TH ST | Owned by City | - | RS-3 | 6 ENGLEWOOD | Unverified | - |
| 20-20-423-019-0000 | 6914 S HALSTED ST | Owned by City | - | C1-2 | 6 ENGLEWOOD | Unverified | - |
| 20-28-100-011-0000 | 7135 S HALSTED ST | Owned by City | - | B1-2 | 6 ENGLEWOOD | Unverified | - |
| 20-28-102-033-0000 | 7150 S LOWE AVE | Owned by City | - | RT-4 | 6 ENGLEWOOD | Verified | 3/4/2004 - |
| 20-28-107-032-0000 | 7140 S STEWART AVE | Owned by City | - | RT-4 | 6 ENGLEWOOD | Unverified | - |
| 20-28-107-034-0000 | 400 W 72ND ST | Owned by City | - | B3-2 | 6 ENGLEWOOD | Unverified | - |
| 20-27-203-025-0000 | 7114 S ST LAWRENCE AVE | Owned by City | - | RS-3 | 6 GREATER GRAND CROSSING | Verified | 3/26/2001 - |
| 20-21-124-013-0000 | 715 W 66TH PL | Owned by City | - | RT-4 | 6 ENGLEWOOD | Partially Verified | - |
| 20-21-123-017-0000 | 722 W 66TH PL | Owned by City | - | RT-4 | 6 ENGLEWOOD | Verified | 11/9/2012 - |
| 20-28-107-001-0000 | 7101 S EGGLESTON AVE | Owned by City | - | RT-4 | 6 ENGLEWOOD | Verified | 10/9/1998 - |
| 20-27-205-015-0000 | 7149 S CHAMPLAIN AVE | Owned by City | - | RS-3 | 6 GREATER GRAND CROSSING | Verified | 4/4/2000 - |
| 20-21-128-004-0000 20-20-227-023-0000 | 6641 S PARNELL AVE 6612 S MORGAN ST | Owned by City Owned by City | - | RT-4 RS-3 | 6 ENGLEWOOD 6 ENGLEWOOD | Partially Verified Verified | 11/28/2017 - |
| | 5 | 5 miles by City | | | 5 2.1022.1000 | · c····cu | 11/20/2017 - |

| 20-29-201-034-0000 20-28-219-008-0000 20-28-226-051-0000 | | | | | | | |
|-----------------------------------------------------------------------------------------------------------------------------------------------------------------------------------------------------------------------------------------------------------------------------------------------------------------------------------------------------------------------------------------------------------------------------------------------------------------------------------------------------------------------------------------------------------------------------------------------------------------------------------------------------------------------------------------------------------------------------------------------------------------------------------------------------------------------------------------------------------------------------------------------------------------------------------------------|--------------------------------------------------------------------------------------------------------------------------------------------------------------------------------------------------------------------------------------------------------------------------------------------------------------------------------------------------------------------------------------------------------------------------------------------------------------------------------------------------------------------------------------------------------------------------------------------------------------------------------------------------------------------------------------------------------------------------------------------------------------------------------------------------------------------------------------------------------------------------------------------------------------------------------------------------------------------------------------------------------------------------------------------------------------------------------------------------------------------------------------------------------------------------------------------------------------------------------------------------------------------------------------------------------------------------------------------------------------------------------------------------------------------------------------------------------------------------------------------------------------------------------------------------------------------------------------------------------------------------------------------------------------------------------------------------------------------------------------------------------------------------------------------------------------------------------------------------------------------------------------------------------------------------------------------------------------------------------------------------------------------------------------------------------------------------------------------------------------------------------|-----------------------------------------------------------------------------------------------------------------------------------------------------------------------------------------------------------------------------------------------------------------------------------------------------------------------------------------------------------------------------------------------------------------------------------------------------------------------------------------------------------------------------------------------------------------------------------------------------------------------------------------------------------------------------------------------------------------------------------------------------------------------------------------------------------------------------------------------------------------------------------------------------------------------------------------------------------------------------------------------------------------------------------------------------------------------------------------------------------------------|-----------------------|------------------------------------------------------------------------------------------------------------------------------------------------------------------------|-----------------------------------------------------------------------------------------------------------------------------------------------------------------------------------------------------------------------------------------------------------------------------------------------------------------------------------------------------------------------------------------------------------------------------------------------------------------------------------------------------------------------------------------------------------------------------------------------------------------------------------------------------------------------------------------------------------------------------------------------------------------------------------------------------------------------------------------------------------------------------------------------------------------------------------------------------------------------------------------------------------------------------------------------------------------------------------------------------------------------------------------------------------------------------------------|----------------------------------------------------------------------------------------------------------------------------------------------------------------------------------------------------------------------------------------------------------------------------------------------------------------------------------------------------------------------------------------------------------------------------------------------------------------------------------------------------------------------------------------------------------------------------------------------------------------------------------------------------------------------------------------------------------------------------------------------------------------------------------------------------------------------------------------------------------------------------------------------------------------------------------------------------------------------------------------------------------------------------------------------------------------------------------------------------------------------------------------------------------------------------------------------------------------------------------------------------------------------------------------------------------------------------------------------------------------------------------------------------------------------------------------------------------------------------------------------------------------------------------------------------------------------------------------------------------------------------------------------------------------------------------------------------------------------------------------------------------------------------------------------------------------------------------------------------------------------------------------------------------------------------------------------------------------------------------------------------------------------------------------------------------------------------------------------------------------------------------------------------------------------------------------------------------------------------------------------------------------------------------------------------------------------------------------------------------------------------------------------------------------------------------------------------------------------------------|------------------------------------------------------------------------------------------------------------------------------------------------------------------------------------------------------------------------------------------------------------------------------------------------------------------------------------------------------------------------------------------------------------------------------------------------------------------------------------------------------------------------------------------------------------------------------------------------------------------------------------------------------------------------------------------------------------------------------------------------------------------------------------------------------------------------------------------------------------------------------------------------------------------------------------------------------------------------------------------------------------------------------------------------------------------------------------------------------------------------------------------------------------------------------------------------------------------------------------------------------------------------------------------------------------------------------------------------------------------------------------------------------------------------------------------------------------------------------------------------------------------------------------------------------|
| | 7136 S ABERDEEN ST | Owned by City | - | RS-3 | 6 ENGLEWOOD | Unverified | - |
| | 7316 S VINCENNES AVE 7359 S VINCENNES AVE | Owned by City Owned by City | - | B3-2 RT-4 | 6 GREATER GRAND CROSSING 6 GREATER GRAND CROSSING | Unverified Unverified | - |
| 20-29-209-003-0000 | 7205 S MAY ST | Owned by City | - | RS-3 | 6 ENGLEWOOD | Unverified | |
| 20-28-122-010-0000 | 7432 S PARNELL AVE | Owned by City | - | RS-3 | 6 ENGLEWOOD | Unverified | - |
| 20-28-200-006-0000 | 7120 S HARVARD AVE | Owned by City | - | RT-4 | 6 GREATER GRAND CROSSING | Unverified | - |
| 20-28-305-020-0000 | 7524 S EGGLESTON AVE | Owned by City | - | RT-4 | 6 GREATER GRAND CROSSING | Unverified | |
| 20-28-306-017-0000 | 7504 S STEWART AVE | Owned by City | - | RT-4 | 6 GREATER GRAND CROSSING | Unverified | |
| 20-28-309-004-0000 | 7609 S UNION AVE | Owned by City | - | RS-3 | 6 AUBURN GRESHAM | Unverified | - |
| 20-28-203-021-0000 | 7140 S WENTWORTH AVE | Owned by City | - | RT-4 | 6 GREATER GRAND CROSSING | Unverified | |
| 20-28-208-008-0000 | 7231 S STEWART AVE | Owned by City | - | RT-4 | 6 GREATER GRAND CROSSING | Unverified | |
| 20-29-108-011-0000 | 1307 W 71ST PL | Owned by City | - | RS-2 | 6 WEST ENGLEWOOD | Unverified | - |
| 20-28-210-026-0000 | 7246 S YALE AVE | Owned by City | - | RT-4 | 6 GREATER GRAND CROSSING | Unverified | - |
| 20-21-324-029-0000 | 7024 S WALLACE ST | Owned by City | - | RS-3 | 6 ENGLEWOOD | Unverified | - |
| 20-21-316-034-0000 | 6946 S WALLACE ST 7035 S EGGLESTON AVE | Owned by City | - | RS-3 RT-4 | 6 ENGLEWOOD 6 ENGLEWOOD | Unverified Unverified | - |
| 20-21-328-014-0000 20-21-301-014-0000 | 6747 S EMERALD AVE | Owned by City Owned by City | - | RT-4 | 6 ENGLEWOOD | Unverified | - |
| 20-22-206-022-0000 | 7336 S EVANS AVE | Owned by City | _ | RS-3 | 6 GREATER GRAND CROSSING | Unverified | |
| 20-21-306-035-0000 | 744 W 69TH ST | Owned by City | - | B3-2 | 6 ENGLEWOOD | Unverified | _ |
| 20-20-219-018-0000 | 6551 S CARPENTER ST | Owned by City | - | RS-3 | 6 ENGLEWOOD | Unverified | |
| 20-20-416-015-0000 | 6951 S RACINE AVE | Owned by City | - | B1-1 | 6 ENGLEWOOD | Unverified | |
| 20-27-214-014-0000 | 7235 S LANGLEY AVE | Owned by City | - | RS-3 | 6 GREATER GRAND CROSSING | Unverified | |
| 20-21-423-013-0000 | 7010 S PERRY AVE | Owned by City | - | RS-3 | 6 GREATER GRAND CROSSING | Unverified | - |
| 20-22-421-038-0000 | 7040 S RHODES AVE | Owned by City | - | RS-3 | 6 GREATER GRAND CROSSING | Unverified | - |
| 20-20-419-007-0000 | 1011 W 69TH ST | Owned by City | - | RS-3 | 6 ENGLEWOOD | Unverified | - |
| 20-28-106-013-0000 | 7155 S NORMAL BLVD | Owned by City | - | RT-4 | 6 ENGLEWOOD | Unverified | |
| 20-21-317-011-0000 | 6938 S PARNELL AVE | Owned by City | - | RT-4 | 6 ENGLEWOOD | Verified | 3/17/2000 - |
| 20-20-219-022-0000 | 6500 S MORGAN ST | Owned by City | - | RS-3 RS-3 | 6 ENGLEWOOD | Partially Verified | - |
| 20-20-228-017-0000 20-20-230-002-0000 | 6645 S MORGAN ST 6603 S PEORIA ST | Owned by City Owned by City | - | RS-3 | 6 ENGLEWOOD 6 ENGLEWOOD | Unverified Unverified | |
| 20-21-125-009-0000 | 649 W 66TH ST | Owned by City | - | RT-4 | 6 ENGLEWOOD | Unverified | |
| 20-20-222-018-0000 | 6545 S PEORIA ST | Owned by City | _ | RS-3 | 6 ENGLEWOOD | Unverified | |
| 20-20-220-034-0000 | 6521 S SANGAMON ST | Owned by City | - | RS-3 | 6 ENGLEWOOD | Unverified | _ |
| 20-21-125-035-0000 | 6638 S LOWE AVE | Owned by City | - | RT-4 | 6 ENGLEWOOD | Partially Verified | _ |
| 20-21-126-028-0000 | 6624 S PARNELL AVE | Owned by City | - | RT-4 | 6 ENGLEWOOD | Partially Verified | |
| 20-21-416-038-0000 | 6911 S PERRY AVE | Owned by City | - | RS-3 | 6 GREATER GRAND CROSSING | Unverified | |
| 20-28-108-014-0000 | 7235 S HALSTED ST | Owned by City | - | B1-2 | 6 ENGLEWOOD | Unverified | - |
| 20-28-200-013-0000 | 7138 S HARVARD AVE | Owned by City | - | RT-4 | 6 GREATER GRAND CROSSING | Unverified | - |
| 20-27-206-023-0000 | 708 E 72ND ST | Owned by City | - | RS-3 | 6 GREATER GRAND CROSSING | Unverified | - |
| 20-28-324-013-0000 | 7839 S LOWE AVE | Owned by City | - | RS-3 | 6 AUBURN GRESHAM | Unverified | |
| 20-28-209-011-0000 | 7239 S HARVARD AVE | Owned by City | - | RM-5 | 6 GREATER GRAND CROSSING | Unverified | - |
| 20-21-324-026-0000 | 7018 S WALLACE ST | Owned by City | - | RS-3 | 6 ENGLEWOOD | Unverified | - |
| 20-21-308-020-0000 | 6820 S LOWE AVE | Owned by City | - | RT-4 | 6 ENGLEWOOD | Unverified | - |
| 20-20-327-035-0000 | 7042 S LOOMIS BLVD | Owned by City | - | RS-3 | 6 WEST ENGLEWOOD | Unverified | - |
| 20-21-326-035-0000 | 7056 S NORMAL BLVD 6633 S PERRY AVE | Owned by City Owned by City | - | RT-4 RS-3 | 6 ENGLEWOOD 6 GREATER GRAND CROSSING | Unverified Unverified | - |
| 20-21-218-012-0000 20-22-315-001-0000 | 6901 S INDIANA AVE | Owned by City | - | B3-1 | 6 GREATER GRAND CROSSING | Unverified | |
| 20-21-302-026-0000 | 6714 S LOWE AVE | Owned by City | _ | RT-4 | 6 ENGLEWOOD | Unverified | |
| 20-21-303-013-0000 | 6722 S PARNELL AVE | Owned by City | - | RT-4 | 6 ENGLEWOOD | Unverified | _ |
| 20-22-414-017-0000 | 6949 S DR MARTIN LUTHER KING JR DR | Owned by City | - | RS-3 | 6 GREATER GRAND CROSSING | Unverified | _ |
| 20-21-307-025-0000 | 6828 S UNION AVE | Owned by City | - | RT-4 | 6 ENGLEWOOD | Unverified | |
| 20-21-308-004-0000 | 6817 S UNION AVE | Owned by City | - | RT-4 | 6 ENGLEWOOD | Unverified | |
| 20-20-419-001-0000 | 1025 W 69TH ST | Owned by City | - | RS-3 | 6 ENGLEWOOD | Unverified | - |
| 20-27-231-022-0000 | 7422 S COTTAGE GROVE AVE | Owned by City | - | B3-2 | 6 GREATER GRAND CROSSING | Unverified | - |
| 20-20-227-026-0000 | 6624 S MORGAN ST | Owned by City | - | RS-3 | 6 ENGLEWOOD | Unverified | - |
| 20-20-430-024-0000 | 7036 S GREEN ST | Owned by City | - | RT-4 | 6 ENGLEWOOD | Unverified | |
| 20-28-105-003-0000 | 7127 S PARNELL AVE | Owned by City | - | RT-4 | 6 ENGLEWOOD | Unverified | - |
| 20-20-219-023-0000 | 6502 S MORGAN ST | Owned by City | - | RS-3 | 6 ENGLEWOOD | Partially Verified | - |
| 20-21-125-020-0000 | 6612 S LOWE AVE | Owned by City | - | RT-4 | 6 ENGLEWOOD | Unverified | - |
| 20-21-125-008-0000 20-20-221-020-0000 | 651 W 66TH ST 6549 S SANGAMON ST | Owned by City Owned by City | - | RT-4 RS-3 | 6 ENGLEWOOD 6 ENGLEWOOD | Unverified Unverified | - |
| 20-20-221-020-0000 | 6634 S UNION AVE | Owned by City | - | RT-4 | 6 ENGLEWOOD | Partially Verified | - |
| | | | | RT-4 | 0 11101111000 | | |
| 20-21-126-039-0000 | | | | | 6 ENGLEWOOD | | |
| 20-21-126-039-0000 20-21-129-024-0000 | 6600 S PARNELL AVE | Owned by City | - | | 6 ENGLEWOOD 6 ENGLEWOOD | Partially Verified | |
| 20-21-126-039-0000 20-21-129-024-0000 20-20-423-016-0000 | | | - | PD 336 RT-4 | 6 ENGLEWOOD 6 ENGLEWOOD 6 ENGLEWOOD | | - - - 12/6/1979 - |
| 20-21-129-024-0000 | 6600 S PARNELL AVE 411 W 66TH ST | Owned by City Owned by City | - | PD 336 | 6 ENGLEWOOD | Partially Verified Partially Verified | 12/6/1979 - |
| 20-21-129-024-0000 20-20-423-016-0000 | 6600 S PARNELL AVE 411 W 66TH ST 6951 S GREEN ST | Owned by City Owned by City Owned by City | - | PD 336 RT-4 | 6 ENGLEWOOD 6 ENGLEWOOD | Partially Verified Partially Verified Verified | 12/6/1979 |
| 20-21-129-024-0000 20-20-423-016-0000 20-28-223-013-0000 | 6600 S PARNELL AVE 411 W 66TH ST 6951 S GREEN ST 7439 S STEWART AVE | Owned by City Owned by City Owned by City Owned by City | - | PD 336 RT-4 RT-4 | 6 ENGLEWOOD 6 ENGLEWOOD 6 GREATER GRAND CROSSING | Partially Verified Partially Verified Verified Unverified | 12/6/1979 |
| 20-21-129-024-0000 20-20-423-016-0000 20-28-223-013-0000 20-28-125-016-0000 20-28-200-001-0000 20-28-309-029-0000 | 6600 S PARNELL AVE 411 W 66TH ST 6951 S GREEN ST 7439 S STEWART AVE 7400 S STEWART AVE 7101 S STEWART AVE 7640 S LOWE AVE | Owned by City Owned by City Owned by City Owned by City Owned by City Owned by City Owned by City | - - - - | PD 336 RT-4 RT-4 RT-4 B3-2 RS-3 | 6 ENGLEWOOD 6 ENGLEWOOD 6 GREATER GRAND CROSSING 6 GREATER GRAND CROSSING 6 GREATER GRAND CROSSING 6 AUBURN GRESHAM | Partially Verified Partially Verified Verified Unverified Unverified Unverified Unverified | 12/6/1979 - |
| 20-21-129-024-0000 20-20-423-016-0000 20-28-223-013-0000 20-28-125-016-0000 20-28-200-001-0000 20-28-309-0000 20-28-309-0000 | 6600 S PARNELL AVE 411 W 66TH ST 6951 S GREEN ST 7439 S STEWART AVE 7400 S STEWART AVE 7101 S STEWART AVE 7640 S LOWE AVE 7835 S LOWE AVE | Owned by City | | PD 336 RT-4 RT-4 RT-4 B3-2 RS-3 | 6 ENGLEWOOD 6 ENGLEWOOD 6 GREATER GRAND CROSSING 6 GREATER GRAND CROSSING 6 GREATER GRAND CROSSING 6 AUBURN GRESHAM 6 AUBURN GRESHAM | Partially Verified Partially Verified Verified Unverified Unverified Unverified Unverified Unverified | 12/6/1979 - |
| 20-21-129-024-0000 20-20-423-016-0000 20-28-223-013-0000 20-28-125-016-0000 20-28-200-001-0000 20-28-309-029-0000 20-28-324-012-0000 20-28-324-012-0000 | 6600 S PARNELL AVE 411 W 66TH ST 6951 S GREEN ST 7439 S STEWART AVE 7400 S STEWART AVE 7101 S STEWART AVE 7640 S LOWE AVE 7351 S PERRY AVE | Owned by City Owned by City | - - - | PD 336 RT-4 RT-4 RT-4 B3-2 RS-3 RS-3 | 6 ENGLEWOOD 6 ENGLEWOOD 6 GREATER GRAND CROSSING 6 GREATER GRAND CROSSING 6 GREATER GRAND CROSSING 6 AUBURN GRESHAM 6 AUBURN GRESHAM 6 GREATER GRAND CROSSING | Partially Verified Partially Verified Verified Unverified Unverified Unverified Unverified Unverified Unverified | 12/6/1979 - |
| 20-21-129-024-0000 20-20-423-016-0000 20-28-223-013-0000 20-28-125-016-0000 20-28-309-029-0000 20-28-309-029-0000 20-28-324-012-0000 20-28-326-018-0000 20-28-317-015-0000 | 6600 S PARNELL AVE 411 W 66TH ST 6951 S GREEN ST 7439 S STEWART AVE 7400 S STEWART AVE 7101 S STEWART AVE 7640 S LOWE AVE 7835 S LOWE AVE 75151 S PERRY AVE 7757 S LOWE AVE | Owned by City Owned by City | | PD 336 RT-4 RT-4 RT-4 B3-2 RS-3 RS-3 RS-3 | 6 ENGLEWOOD 6 ENGLEWOOD 6 GREATER GRAND CROSSING 6 GREATER GRAND CROSSING 6 GREATER GRAND CROSSING 6 AUBURN GRESHAM 6 AUBURN GRESHAM 6 GREATER GRAND CROSSING 6 AUBURN GRESHAM 6 AUBURN GRESHAM | Partially Verified Partially Verified Verified Unverified Unverified Unverified Unverified Unverified Unverified Unverified Unverified | |
| 20-21-129-024-0000 20-20-423-016-0000 20-28-223-013-0000 20-28-125-016-0000 20-28-200-001-0000 20-28-200-001-0000 20-28-324-012-0000 20-28-317-015-0000 20-28-317-015-0000 20-21-306-022-0000 | 6600 S PARNELL AVE 411 W 66TH ST 6951 S GREEN ST 7439 S STEWART AVE 7400 S STEWART AVE 7101 S STEWART AVE 7640 S LOWE AVE 7835 S LOWE AVE 7151 S PERRY AVE 7757 S LOWE AVE 6808 S EMERALD AVE | Owned by City | - - - | PD 336 RT-4 RT-4 RT-4 B3-2 RS-3 RS-3 RS-3 RT-4 RT-4 | 6 ENGLEWOOD 6 ENGLEWOOD 6 GREATER GRAND CROSSING 6 GREATER GRAND CROSSING 6 GREATER GRAND CROSSING 6 AUBURN GRESHAM 6 AUBURN GRESHAM 6 GREATER GRAND CROSSING 6 AUBURN GRESHAM 6 ENGLEWOOD | Partially Verified Partially Verified Verified Unverified Unverified Unverified Unverified Unverified Unverified Unverified Unverified Verified | 12/6/1979 - |
| 20-21-129-024-0000 20-20-423-016-0000 20-28-223-013-0000 20-28-125-016-0000 20-28-200-001-0000 20-28-309-029-0000 20-28-324-012-0000 20-28-324-012-0000 20-28-317-015-0000 20-21-306-022-0000 20-20-319-006-0000 | 6600 S PARNELL AVE 411 W 66TH ST 6951 S GREEN ST 7439 S STEWART AVE 7400 S STEWART AVE 7101 S STEWART AVE 7640 S LOWE AVE 7535 S LOWE AVE 7151 S PERRY AVE 7757 S LOWE AVE 6808 S EMERALD AVE 1413 W 69TH ST | Owned by City Owned by City | - - - | PD 336 RT-4 RT-4 RT-4 B3-2 RS-3 RS-3 RS-3 RT-4 RT-4 | 6 ENGLEWOOD 6 ENGLEWOOD 6 ENGLETER GRAND CROSSING 6 GREATER GRAND CROSSING 6 GREATER GRAND CROSSING 6 AUBURN GRESHAM 6 AUBURN GRESHAM 6 GREATER GRAND CROSSING 6 AUBURN GRESHAM 6 GREATER GRAND CROSSING 6 AUBURN GRESHAM 6 ENGLEWOOD 6 WEST ENGLEWOOD | Partially Verified Partially Verified Verified Unverified Unverified Unverified Unverified Unverified Unverified Unverified Unverified Unverified Unverified | |
| 20-21-129-024-0000 20-20-423-016-0000 20-28-223-013-0000 20-28-125-016-0000 20-28-125-016-0000 20-28-309-029-0000 20-28-324-012-0000 20-28-317-015-0000 20-21-306-0022-0000 20-20-319-006-0000 20-20-319-006-0000 20-20-323-023-0000 | 6600 S PARNELL AVE 411 W 66TH ST 6951 S GREEN ST 7439 S STEWART AVE 7400 S STEWART AVE 7101 S STEWART AVE 7640 S LOWE AVE 7835 S LOWE AVE 7151 S PERRY AVE 7757 S LOWE AVE 6808 S EMERALD AVE | Owned by City | - - - | PD 336 RT-4 RT-4 RT-4 B3-2 RS-3 RS-3 RS-3 RT-4 RT-4 | 6 ENGLEWOOD 6 ENGLEWOOD 6 GREATER GRAND CROSSING 6 GREATER GRAND CROSSING 6 GREATER GRAND CROSSING 6 AUBURN GRESHAM 6 AUBURN GRESHAM 6 AUBURN GRESHAM 6 EREATER GRAND CROSSING 6 AUBURN GRESHAM 6 ENGLEWOOD 6 WEST ENGLEWOOD | Partially Verified Partially Verified Verified Unverified Unverified Unverified Unverified Unverified Unverified Unverified Unverified Verified | |
| 20-21-129-024-0000 20-20-423-016-0000 20-28-223-013-0000 20-28-125-016-0000 20-28-200-001-0000 20-28-309-029-0000 20-28-324-012-0000 20-28-324-012-0000 20-28-317-015-0000 20-21-306-022-0000 20-20-319-006-0000 | 6600 S PARNELL AVE 411 W 66TH ST 6951 S GREEN ST 7439 S STEWART AVE 7400 S STEWART AVE 7400 S STEWART AVE 7640 S LOWE AVE 7835 S LOWE AVE 7835 S LOWE AVE 7757 S LOWE AVE 6808 S EMERALD AVE 1413 W 69TH ST 6934 S RACINE AVE | Owned by City | - - - | PD 336 RT-4 RT-4 RT-4 B3-2 RS-3 RS-3 RS-3 RT-4 RT-4 RS-3 B1-1 | 6 ENGLEWOOD 6 ENGLEWOOD 6 ENGLETER GRAND CROSSING 6 GREATER GRAND CROSSING 6 GREATER GRAND CROSSING 6 AUBURN GRESHAM 6 AUBURN GRESHAM 6 GREATER GRAND CROSSING 6 AUBURN GRESHAM 6 GREATER GRAND CROSSING 6 AUBURN GRESHAM 6 ENGLEWOOD 6 WEST ENGLEWOOD | Partially Verified Partially Verified Verified Unverified Unverified Unverified Unverified Unverified Unverified Unverified Unverified Unverified Unverified Unverified Unverified Unverified Unverified Unverified Unverified Unverified Unverified Unverified Unverified Unverified Unverified Unverified Unverified Unverified Unverified Unverified Unverified Unverified Unverified Unverified Unverified Unverified Unverified Unverified Unverified Unverified Unverified Unverified Unverified Unverified Unverified Unverified Unverified Unverified Unverified Unverified Unverified Unverified Unverified Unverified Unverified Unverified Unverified Unverified Unverified Unverified Unverified Unverified Unverified Unverified Unverified Unverified Unverified Unverified Unverified Unverified Unverified Unverified Unverified Unverified Unverified Unverified Unverified Unverified Unverified Unverified Unverified Unverified Unverified Unverified Unverified Unverified Unverified Unverified Unverified Unverified Unverified Unverified Unverified Unverified Unverified Unverified Unverified Unverified Unverified Unverified Unverified Unverified Unverified Unverified Unverified Unverified Unverified Unverified Unverified Unverified Unverified Unverified Unverified Unverified Unverified Unverified Unverified Unverified Unverified Unverified Unverified Unverified Unverified Unverified Unverified Unverified Unverified Unverified Unverified Unverified Unverified Unverified Unverified Unverified Unverified Unverified Unverified Unverified Unverified Unverified Unverified Unverified Unverified Unverified Unverified Unverified Unverified Unverified Unverified Unverified Unverified Unverified Unverified Unverified Unverified Unverified Unverified Unverified Unverified Unverified Unverified Unverified Unverified Unverified Unverified Unverified Unverified Unverified Unverified Unve | |
| 20-21-129-024-0000 20-20-423-016-0000 20-28-223-013-0000 20-28-125-016-0000 20-28-200-001-0000 20-28-309-029-0000 20-28-324-012-0000 20-28-317-015-0000 20-28-317-015-0000 20-21-306-022-0000 20-20-319-006-0000 20-20-319-006-0000 20-21-308-006-0000 20-21-308-006-0000 20-21-308-010-0000 | 6600 S PARNELL AVE 411 W 66TH ST 6951 S GREEN ST 7439 S STEWART AVE 7400 S STEWART AVE 7101 S STEWART AVE 7640 S LOWE AVE 7835 S LOWE AVE 7151 S PERRY AVE 7757 S LOWE AVE 6808 S EMERALD AVE 1413 W 69TH ST 6934 S RACINE AVE 6839 S UNION AVE | Owned by City | - - - - - | PD 336 RT-4 RT-4 RT-4 B3-2 RS-3 RS-3 RS-3 RT-4 RT-4 RS-3 B1-1 RT-4 | 6 ENGLEWOOD 6 ENGLEWOOD 6 GREATER GRAND CROSSING 6 GREATER GRAND CROSSING 6 GREATER GRAND CROSSING 6 AUBURN GRESHAM 6 AUBURN GRESHAM 6 GREATER GRAND CROSSING 6 AUBURN GRESHAM 6 GREATER GRAND CROSSING 6 AUBURN GRESHAM 6 ENGLEWOOD 6 WEST ENGLEWOOD 6 ENGLEWOOD 6 ENGLEWOOD 6 ENGLEWOOD | Partially Verified Partially Verified Verified Unverified | |
| 20-21-129-024-0000 20-20-423-016-0000 20-28-223-013-0000 20-28-125-016-0000 20-28-200-001-0000 20-28-200-001-0000 20-28-324-012-0000 20-28-326-018-0000 20-28-306-018-0000 20-28-319-006-0000 20-20-319-006-0000 20-20-308-3023-0000 20-21-308-006-0000 | 6600 S PARNELL AVE 411 W 66TH ST 6951 S GREEN ST 7439 S STEWART AVE 7400 S STEWART AVE 7101 S STEWART AVE 7640 S LOWE AVE 7835 S LOWE AVE 7835 S LOWE AVE 7575 S LOWE AVE 6808 S EMERALD AVE 1413 W 69TH ST 6934 S RACINE AVE 6723 S UNION AVE | Owned by City | - - - - - | PD 336 RT-4 RT-4 RT-4 B3-2 RS-3 RS-3 RS-3 RT-4 RT-4 RS-3 B1-1 RT-4 | 6 ENGLEWOOD 6 ENGLEWOOD 6 GREATER GRAND CROSSING 6 GREATER GRAND CROSSING 6 GREATER GRAND CROSSING 6 GREATER GRAND CROSSING 6 AUBURN GRESHAM 6 AUBURN GRESHAM 6 GREATER GRAND CROSSING 6 AUBURN GRESHAM 6 ENGLEWOOD 6 WEST ENGLEWOOD 6 ENGLEWOOD 6 ENGLEWOOD | Partially Verified Partially Verified Verified Unverified | |
| 20-21-129-024-0000 20-20-423-016-0000 20-28-223-013-0000 20-28-125-016-0000 20-28-125-016-0000 20-28-309-029-0000 20-28-324-012-0000 20-28-317-015-0000 20-21-306-0022-0000 20-20-319-006-0000 20-21-308-005-0000 20-21-308-005-0000 20-21-308-005-0000 20-21-308-005-0000 20-21-308-005-0000 20-21-308-005-0000 20-21-308-005-0000 20-21-308-005-0000 20-21-308-005-0000 | 6600 S PARNELL AVE 411 W 66TH ST 6951 S GREEN ST 7439 S STEWART AVE 7400 S STEWART AVE 7400 S LOWE AVE 7835 S LOWE AVE 7835 S LOWE AVE 7757 S LOWE AVE 7757 S LOWE AVE 6808 S EMERALD AVE 1413 W 69TH ST 6934 S RACINE AVE 6723 S UNION AVE 6733 S UNION AVE 6339 S UNION AVE 7033 S ADA ST | Owned by City | - - - - - | PD 336 RT-4 RT-4 B3-2 RS-3 RS-3 RT-4 RT-4 RS-3 B1-1 RT-4 RT-4 RS-3 RT-4 | 6 ENGLEWOOD 6 ENGLEWOOD 6 GREATER GRAND CROSSING 6 GREATER GRAND CROSSING 6 GREATER GRAND CROSSING 6 AUBURN GRESHAM 6 AUBURN GRESHAM 6 GREATER GRAND CROSSING 6 AUBURN GRESHAM 6 GREATER GRAND CROSSING 6 AUBURN GRESHAM 6 ENGLEWOOD 6 WEST ENGLEWOOD 6 ENGLEWOOD | Partially Verified Partially Verified Verified Unverified | |
| 20-21-129-024-0000 20-20-423-016-0000 20-28-213-013-0000 20-28-125-016-0000 20-28-200-001-0000 20-28-304-012-0000 20-28-324-012-0000 20-28-334-012-0000 20-21-306-002-0000 20-21-306-002-0000 20-21-308-010-0000 20-21-308-010-0000 20-21-308-010-0000 20-20-329-013-0000 20-21-308-010-0000 20-21-328-036-0000 20-21-328-036-0000 20-21-328-036-0000 20-21-328-036-0000 | 6600 S PARNELL AVE 411 W 66TH ST 6951 S GREEN ST 7439 S STEWART AVE 7400 S STEWART AVE 7400 S LOWE AVE 7835 S LOWE AVE 7835 S LOWE AVE 7757 S LOWE AVE 7757 S LOWE AVE 46808 S EMERALD AVE 4113 W 69TH ST 6934 S RACINE AVE 6723 S UNION AVE 6733 S UNION AVE 7033 S ADA ST 6748 S SANGAMON ST 6615 S STEWART AVE 7052 S STEWART AVE | Owned by City | | PD 336 RT-4 RT-4 RT-4 B3-2 RS-3 RS-3 RT-4 RS-3 B1-1 RT-4 RS-3 RT-4 RT-4 RT-4 RT-4 | 6 ENGLEWOOD 6 ENGLEWOOD 6 GREATER GRAND CROSSING 6 GREATER GRAND CROSSING 6 GREATER GRAND CROSSING 6 GREATER GRAND CROSSING 6 AUBURN GRESHAM 6 AUBURN GRESHAM 6 GREATER GRAND CROSSING 6 AUBURN GRESHAM 6 ENGLEWOOD 6 WEST ENGLEWOOD 6 ENGLEWOOD | Partially Verified Partially Verified Verified Unverified | |
| 20-21-129-024-0000 20-20-423-016-0000 20-28-213-016-0000 20-28-125-016-0000 20-28-200-001-0000 20-28-200-001-0000 20-28-206-018-0000 20-28-206-018-0000 20-28-306-018-0000 20-21-306-022-0000 20-20-319-006-0000 20-21-308-010-0000 20-21-308-010-0000 20-21-308-010-0000 20-21-308-010-0000 20-21-308-010-0000 20-21-308-010-0000 20-21-308-010-0000 20-21-214-006-0000 20-21-214-006-0000 20-21-214-006-0000 20-21-400-0000 20-21-400-00000 20-21-400-0010000 | 6600 S PARNELL AVE 411 W 66TH ST 7439 S STEWART AVE 7400 S STEWART AVE 7400 S STEWART AVE 7610 S LOWE AVE 7835 S LOWE AVE 7835 S LOWE AVE 7757 S LOWE AVE 7757 S LOWE AVE 6808 S EMERALD AVE 413 W 69TH ST 6934 S RACINE AVE 6839 S UNION AVE 6839 S UNION AVE 6339 S UNION AVE 6335 S STEWART AVE 6705 S STEWART AVE 6705 S STEWART AVE 6707 S STEWART AVE | Owned by City | | PD 336 RT-4 RT-4 RT-4 B3-2 RS-3 RS-3 RS-3 RT-4 RT-4 RT-4 RT-4 RT-4 RT-4 RT-4 RT-4 | 6 ENGLEWOOD 6 ENGLEWOOD 6 ENGLEMOOD 6 GREATER GRAND CROSSING 6 GREATER GRAND CROSSING 6 GREATER GRAND CROSSING 6 GREATER GRAND CROSSING 6 AUBURN GRESHAM 6 AUBURN GRESHAM 6 GREATER GRAND CROSSING 6 AUBURN GRESHAM 6 ENGLEWOOD 6 WEST ENGLEWOOD 6 ENGLEWOOD | Partially Verified Partially Verified Verified Unverified | |
| 20-21-129-024-0000 20-20-423-016-0000 20-28-213-013-0000 20-28-2125-016-0000 20-28-200-001-0000 20-28-309-029-0000 20-28-324-012-0000 20-28-317-015-0000 20-28-317-015-0000 20-21-319-006-0000 20-20-319-006-0000 20-21-318-006-0000 20-21-318-006-0000 20-21-318-006-0000 20-21-318-006-0000 20-21-318-006-0000 20-21-328-013-0000 20-21-328-036-0000 20-21-328-036-0000 20-21-328-036-0000 20-21-328-036-0000 20-21-218-010-0000 20-21-218-010-0000 | 6600 S PARNELL AVE 411 W 66TH ST 6951 S GREEN ST 7439 S STEWART AVE 7400 S STEWART AVE 7400 S STEWART AVE 7610 S LOWE AVE 7835 S LOWE AVE 6808 S EMERALD AVE 1413 W 69TH ST 6934 S RACINE AVE 6828 S UNION AVE 6839 S UNION AVE 7033 S ADA ST 6748 S SANGAMON ST 6615 S STEWART AVE 7052 S STEWART AVE 6707 S STEWART AVE 6625 S PERRY AVE | Owned by City | | PD 336 RT-4 RT-4 RT-4 B3-2 RS-3 RS-3 RT-4 RT-4 RT-4 RT-4 RT-4 RS-3 RT-4 RT-4 RT-4 RT-4 RT-4 RT-4 RT-4 RT-4 | 6 ENGLEWOOD 6 ENGLEWOOD 6 ENGLEWOOD 6 GREATER GRAND CROSSING 6 GREATER GRAND CROSSING 6 GREATER GRAND CROSSING 6 AUBURN GRESHAM 6 AUBURN GRESHAM 6 GREATER GRAND CROSSING 6 AUBURN GRESHAM 6 ENGLEWOOD 6 WEST ENGLEWOOD 6 WEST ENGLEWOOD 6 ENGLEWOOD 6 WEST ENGLEWOOD 6 GREATER GRAND CROSSING | Partially Verified Partially Verified Verified Unverified | |
| 20-21-129-024-0000 20-20-423-016-0000 20-28-213-013-0000 20-28-125-016-0000 20-28-200-001-0000 20-28-304-001-0000 20-28-304-012-0000 20-28-317-015-0000 20-21-306-0022-0000 20-21-308-0010-0000 20-21-308-010-0000 20-21-308-010-0000 20-21-308-010-0000 20-21-328-036-0000 20-21-328-036-0000 20-21-328-036-0000 20-21-328-036-0000 20-21-328-036-0000 20-21-340-0010000 20-21-340-0010000 20-21-340-0010000 20-21-310-0000 20-21-310-00000 20-21-310-00000 20-21-310-00000 20-21-310-00000 20-21-310-00000 20-21-310-00000 20-21-310-000000000000000000000000000000 | 6600 S PARNELL AVE 411 W 66TH ST 7439 S STEWART AVE 7400 S STEWART AVE 7400 S STEWART AVE 7610 S LOWE AVE 7835 S LOWE AVE 7757 S LOWE AVE 7757 S LOWE AVE 6808 S EMERALD AVE 1413 W 69TH ST 6934 S RACINE AVE 6723 S UNION AVE 6733 S UNION AVE 7033 S ADA ST 6748 S SANGAMON ST 6615 S STEWART AVE 7052 S STEWART AVE 6707 S STEWART AVE 6707 S STEWART AVE 6716 S NORMAL BLVD | Owned by City | | PD 336 RT-4 RT-4 RT-4 RT-4 RT-6 RT-9 RT-9 RT-9 RT-9 RT-9 RT-9 RT-9 RT-9 | 6 ENGLEWOOD 6 ENGLEWOOD 6 GREATER GRAND CROSSING 6 GREATER GRAND CROSSING 6 GREATER GRAND CROSSING 6 GREATER GRAND CROSSING 6 AUBURN GRESHAM 6 AUBURN GRESHAM 6 ENGLEWOOD 6 WEST ENGLEWOOD 6 WEST ENGLEWOOD 6 GREATER GRAND CROSSING 6 GREATER GRAND CROSSING | Partially Verified Partially Verified Verified Unverified | |
| 20-21-129-024-0000 20-20-423-016-0000 20-28-213-016-0000 20-28-125-016-0000 20-28-200-001-0000 20-28-200-001-0000 20-28-206-018-0000 20-28-324-012-0000 20-28-324-012-0000 20-21-306-022-0000 20-21-306-022-0000 20-21-308-010-0000 20-21-308-010-0000 20-21-308-010-0000 20-21-308-010-0000 20-21-308-010-0000 20-21-308-010-0000 20-21-308-010-0000 20-21-218-010-0000 20-21-218-010-0000 20-21-218-010-0000 20-21-308-010-0000 20-21-308-010-0000 20-21-308-010-0000 20-21-308-010-0000 20-21-308-010-0000 20-21-308-010-0000 20-21-308-010-0000 20-21-308-010-0000 20-21-308-010-0000 20-21-304-042-0000 20-21-40-0-010-0000 20-21-308-010-0000 | 6600 S PARNELL AVE 411 W 66TH ST 7439 S STEWART AVE 7400 S STEWART AVE 7400 S STEWART AVE 7501 S STEWART AVE 7604 S LOWE AVE 7515 PERRY AVE 7575 S LOWE AVE 7575 S LOWE AVE 6808 S EMERALD AVE 1413 W 69TH ST 6934 S RACINE AUE 6839 S LINION AVE 6635 S STEWART AVE 6705 S STEWART AVE 6707 S STEWART AVE 6707 S STEWART AVE 6707 S STEWART AVE 6716 S NORMAL BLVD 7040 S PRINCETON AVE | Owned by City | | PD 336 RT-4 RT-4 RT-4 B3-2 RS-3 RS-3 RS-3 RS-3 RT-4 RT-4 RT-4 RT-4 RT-4 RT-4 RT-4 RT-4 | 6 ENGLEWOOD 6 ENGLEWOOD 6 GREATER GRAND CROSSING 6 GREATER GRAND CROSSING 6 GREATER GRAND CROSSING 6 GREATER GRAND CROSSING 6 AUBURN GRESHAM 6 AUBURN GRESHAM 6 GREATER GRAND CROSSING 6 AUBURN GRESHAM 6 ENGLEWOOD 6 WEST ENGLEWOOD 6 GREATER GRAND CROSSING 6 ENGLEWOOD 6 GREATER GRAND CROSSING | Partially Verified Partially Verified Verified Unverified | |
| 20-21-129-024-0000 20-20-423-016-0000 20-28-213-018-0000 20-28-125-016-0000 20-28-125-016-0000 20-28-309-029-0000 20-28-324-012-0000 20-28-314-012-0000 20-28-317-015-0000 20-21-306-0022-0000 20-21-306-0022-0000 20-21-308-006-0000 20-21-308-010-0000 20-21-308-010-0000 20-21-308-006-0000 20-21-308-006-0000 20-21-308-006-0000 20-21-308-006-0000 20-21-318-010-0000 20-21-318-010-0000 20-21-318-010-0000 20-21-318-010-0000 20-21-304-0042-0000 20-21-304-042-0000 20-21-342-0034-0000 20-21-414-034-0000 | 6600 S PARNELL AVE 411 W 66TH ST 6951 S GREEN ST 7439 S STEWART AVE 7400 S STEWART AVE 7400 S STEWART AVE 7600 S LOWE AVE 7835 S LOWE AVE 7835 S LOWE AVE 7835 S LOWE AVE 7835 S LOWE AVE 6808 S EMERALD AVE 1413 W 69TH ST 6934 S RACINE AVE 6723 S UNION AVE 6839 S UNION AVE 7033 S ADA ST 6748 S SANGAMON ST 6615 S STEWART AVE 7052 S STEWART AVE 6707 S STEWART AVE 6725 S PERRY AVE 6726 S NORMAL BLVD 7040 S PRINCETON AVE 6842 S GREEN ST | Owned by City | | PD 336 RT-4 RT-4 RT-4 RT-4 RT-6 B3-2 RS-3 RS-3 RS-3 RT-4 RT-4 RS-3 RT-4 RT-4 RS-3 RT-4 RT-4 RT-4 RT-4 RT-4 RT-4 RT-4 RT-4 | 6 ENGLEWOOD 6 ENGLEWOOD 6 GREATER GRAND CROSSING 6 GREATER GRAND CROSSING 6 GREATER GRAND CROSSING 6 GREATER GRAND CROSSING 6 AUBURN GRESHAM 6 AUBURN GRESHAM 6 GREATER GRAND CROSSING 6 AUBURN GRESHAM 6 ENGLEWOOD 6 WEST ENGLEWOOD 6 WEST ENGLEWOOD 6 GREATER GRAND CROSSING 6 ENGLEWOOD 6 GREATER GRAND CROSSING 6 GREATER GRAND CROSSING 6 GREATER GRAND CROSSING | Partially Verified Partially Verified Verified Unverified | |
| 20-21-129-024-0000 20-20-423-016-0000 20-28-213-018-0000 20-28-125-016-0000 20-28-200-001-0000 20-28-200-001-0000 20-28-324-012-0000 20-28-334-012-0000 20-28-319-015-0000 20-21-306-0022-0000 20-21-308-010-0000 20-21-308-010-0000 20-21-308-010-0000 20-21-328-036-0000 20-21-328-036-0000 20-21-328-036-0000 20-21-328-036-0000 20-21-328-036-0000 20-21-3400-0000 20-21-3400-0000 20-21-3400-0000 20-21-3400-0000 20-21-3400-0000 20-21-3400-0000 20-21-3400-0000 20-21-3400-0000 20-21-3400-0000 20-21-3400-0000 20-21-3400-0000 20-21-3400-0000 20-21-3400-0000 20-21-3400-0000 20-21-3400-0000 20-21-307-005-0000 | 6600 S PARNELL AVE 411 W 66TH ST 7439 S STEWART AVE 7400 S STEWART AVE 7400 S STEWART AVE 7610 S STEWART AVE 7615 S PERRY AVE 7757 S LOWE AVE 7757 S LOWE AVE 6800 S EMERALD AVE 1413 W 69TH ST 6934 S RACINE AVE 6723 S UNION AVE 6733 S UNION AVE 7033 S ADA ST 6748 S SANGAMON ST 6615 S STEWART AVE 7052 S STEWART AVE 6707 S STEWART AVE 6707 S STEWART AVE 6716 S NORMAL BLVD 7040 S PRINCETON AVE 6842 S GREEN ST 68409 S EMERALD AVE | Owned by City | | PD 336 RT-4 RT-4 RT-4 RT-4 RT-5 RS-3 RS-3 RS-3 RS-3 RS-3 RS-3 RT-4 RT-4 RT-4 RT-4 RT-4 RT-4 RT-4 RT-4 | 6 ENGLEWOOD 6 ENGLEWOOD 6 GREATER GRAND CROSSING 6 GREATER GRAND CROSSING 6 GREATER GRAND CROSSING 6 GREATER GRAND CROSSING 6 AUBURN GRESHAM 6 AUBURN GRESHAM 6 GREATER GRAND CROSSING 6 AUBURN GRESHAM 6 ENGLEWOOD 6 WEST ENGLEWOOD 6 GREATER GRAND CROSSING 6 ENGLEWOOD 6 ENGLEWOOD 6 GREATER GRAND CROSSING 6 ENGLEWOOD 6 ENGLEWOOD 6 ENGLEWOOD 6 GREATER GRAND CROSSING 6 ENGLEWOOD | Partially Verified Partially Verified Verified Unverified | |
| 20-21-129-024-0000 20-20-423-016-0000 20-28-213-018-0000 20-28-125-016-0000 20-28-125-016-0000 20-28-309-029-0000 20-28-324-012-0000 20-28-314-012-0000 20-28-317-015-0000 20-21-306-0022-0000 20-21-306-0022-0000 20-21-308-006-0000 20-21-308-010-0000 20-21-308-010-0000 20-21-308-006-0000 20-21-308-006-0000 20-21-308-006-0000 20-21-308-006-0000 20-21-318-010-0000 20-21-318-010-0000 20-21-318-010-0000 20-21-318-010-0000 20-21-304-0042-0000 20-21-304-042-0000 20-21-342-0034-0000 20-21-414-034-0000 | 6600 S PARNELL AVE 411 W 66TH ST 6951 S GREEN ST 7439 S STEWART AVE 7400 S STEWART AVE 7400 S STEWART AVE 7600 S LOWE AVE 7835 S LOWE AVE 7835 S LOWE AVE 7835 S LOWE AVE 7835 S LOWE AVE 6808 S EMERALD AVE 1413 W 69TH ST 6934 S RACINE AVE 6723 S UNION AVE 6839 S UNION AVE 7033 S ADA ST 6748 S SANGAMON ST 6615 S STEWART AVE 7052 S STEWART AVE 6707 S STEWART AVE 6725 S PERRY AVE 6726 S NORMAL BLVD 7040 S PRINCETON AVE 6842 S GREEN ST | Owned by City | | PD 336 RT-4 RT-4 RT-4 RT-4 RT-6 B3-2 RS-3 RS-3 RS-3 RT-4 RT-4 RS-3 RT-4 RT-4 RS-3 RT-4 RT-4 RT-4 RT-4 RT-4 RT-4 RT-4 RT-4 | 6 ENGLEWOOD 6 ENGLEWOOD 6 GREATER GRAND CROSSING 6 GREATER GRAND CROSSING 6 GREATER GRAND CROSSING 6 GREATER GRAND CROSSING 6 AUBURN GRESHAM 6 AUBURN GRESHAM 6 GREATER GRAND CROSSING 6 AUBURN GRESHAM 6 ENGLEWOOD 6 WEST ENGLEWOOD 6 WEST ENGLEWOOD 6 GREATER GRAND CROSSING 6 ENGLEWOOD 6 GREATER GRAND CROSSING 6 GREATER GRAND CROSSING 6 GREATER GRAND CROSSING | Partially Verified Partially Verified Verified Unverified | |
| 20-21-129-024-0000 20-20-423-016-0000 20-28-213-016-0000 20-28-2125-016-0000 20-28-200-001-0000 20-28-200-001-0000 20-28-206-018-0000 20-28-206-018-0000 20-28-206-018-0000 20-21-306-022-0000 20-21-306-022-0000 20-21-308-010-0000 20-21-308-010-0000 20-21-308-010-0000 20-21-308-010-0000 20-21-308-010-0000 20-21-308-010-0000 20-21-308-010-0000 20-21-218-010-0000 20-21-218-010-0000 20-21-308-010-0000 20-21-308-010-0000 20-21-308-010-0000 20-21-308-010-0000 20-21-308-010-0000 20-21-308-010-0000 20-21-308-010-0000 20-21-308-010-0000 20-21-308-010-0000 20-21-309-010-0000 20-21-309-010-0000 20-21-309-010-0000 20-21-309-010-0000 20-21-309-010-0000 20-21-309-010-0000 20-21-309-010-0000 20-21-309-00000 20-21-309-0000000000000000000000000000000000 | 6600 S PARNELL AVE 411 W 66TH ST 7439 S STEWART AVE 7400 S STEWART AVE 7400 S STEWART AVE 7601 S LOWE AVE 7835 S LOWE AVE 7835 S LOWE AVE 7151 S PERRY AVE 7757 S LOWE AVE 6808 S EMERALD AVE 1413 W 69TH ST 6934 S RACINE AVE 6723 S UNION AVE 6839 S UNION AVE 6839 S UNION AVE 7033 S ADA ST 6748 S SANGAMON ST 6615 S STEWART AVE 6707 S STEWART AVE 6625 S PERRY AVE 6632 S PERRY AVE | Owned by City | | PD 336 RT-4 RT-4 RT-4 RT-4 B3-2 RS-3 RS-3 RS-3 RT-4 RT-4 RT-4 RT-4 RT-4 RT-4 RT-4 RT-4 | 6 ENGLEWOOD 6 ENGLEWOOD 6 ENGLEMOOD 6 GREATER GRAND CROSSING 6 GREATER GRAND CROSSING 6 GREATER GRAND CROSSING 6 GREATER GRAND CROSSING 6 AUBURN GRESHAM 6 GREATER GRAND CROSSING 6 AUBURN GRESHAM 6 ENGLEWOOD 6 WEST ENGLEWOOD 6 GREATER GRAND CROSSING | Partially Verified Partially Verified Verified Unverified | |
| 20-21-129-024-0000 20-20-423-016-0000 20-28-125-016-0000 20-28-125-016-0000 20-28-125-016-0000 20-28-309-029-0000 20-28-324-012-0000 20-28-324-012-0000 20-28-317-015-0000 20-21-306-022-0000 20-21-306-022-0000 20-21-308-0010-0000 20-21-308-0010-0000 20-21-308-0010-0000 20-21-308-0000 20-21-308-0000 20-21-308-0000 20-21-308-0000 20-21-318-010-0000 20-21-318-010-0000 20-21-318-010-0000 20-21-318-010-0000 20-21-318-010-0000 20-21-318-010-0000 20-21-318-010-0000 20-21-318-010-0000 20-21-319-0000 20-21-319-00000 20-21-319-00000 20-21-319-00000 20-21-319-00000 20-21-319-000000 20-21-307-005-00000 20-22-100-00000000000000000000000 | 6600 S PARNELL AVE 411 W 66TH ST 6951 S GREEN ST 7439 S STEWART AVE 7400 S STEWART AVE 7400 S STEWART AVE 7600 S LOWE AVE 7835 S LOWE AVE 6808 S EMERALD AVE 1413 W 69TH ST 6934 S RACINE AVE 6839 S UNION AVE 6839 S UNION AVE 6839 S UNION AVE 7033 S ADA ST 6748 S SANGAMON ST 6615 S STEWART AVE 7052 S STEWART AVE 6707 S STEWART AVE 6707 S STEWART AVE 6716 S NORMAL BLVD 7040 S PRINCETON AVE 6842 S GREEN ST 6809 S EMERALD AVE 6625 S PERRY AVE 6716 S NORMAL BLVD 7040 S PRINCETON AVE 6842 S GREEN ST 6809 S EMERALD AVE 6605 E S TST ST 7125 S HALSTED ST | Owned by City | | PD 336 RT-4 RT-4 RT-4 RT-6 RT-9 RT-9 RT-9 RT-9 RT-9 RT-9 RT-9 RT-9 | 6 ENGLEWOOD 6 ENGLEWOOD 6 GREATER GRAND CROSSING 6 GREATER GRAND CROSSING 6 GREATER GRAND CROSSING 6 GREATER GRAND CROSSING 6 AUBURN GRESHAM 6 AUBURN GRESHAM 6 GREATER GRAND CROSSING 6 AUBURN GRESHAM 6 ENGLEWOOD 6 WEST ENGLEWOOD 6 WEST ENGLEWOOD 6 GREATER GRAND CROSSING 6 ENGLEWOOD | Partially Verified Partially Verified Verified Unverified | |
| 20-21-129-024-0000 20-20-423-016-0000 20-28-213-018-0000 20-28-125-016-0000 20-28-200-001-0000 20-28-200-001-0000 20-28-324-012-0000 20-28-324-012-0000 20-28-319-015-0000 20-21-306-0022-0000 20-21-308-010-0000 20-21-308-010-0000 20-21-308-010-0000 20-21-328-036-0000 20-21-328-036-0000 20-21-328-036-0000 20-21-328-036-0000 20-21-328-036-0000 20-21-328-036-0000 20-21-328-036-0000 20-21-328-036-0000 20-21-328-036-0000 20-21-328-036-0000 20-21-328-036-0000 20-21-319-0000 20-21-319-0000 20-21-319-0000 20-21-319-0000 20-21-319-0000 20-21-319-0000 20-21-319-00000 20-21-319-00000 20-21-319-00000 20-21-319-000000 20-21-319-00000000 20-28-100-000000000000000000000000000000 | 6600 S PARNELL AVE 411 W 66TH ST 7439 S STEWART AVE 7400 S STEWART AVE 7400 S STEWART AVE 7610 S S LOWE AVE 7835 S LOWE AVE 7835 S LOWE AVE 7835 S LOWE AVE 7757 S LOWE AVE 6808 S EMERALD AVE 1413 W 69TH ST 6934 S RACINE AVE 6723 S UNION AVE 6733 S UNION AVE 6733 S UNION AVE 6733 S ADA ST 6748 S SANGAMON ST 6615 S STEWART AVE 7052 S STEWART AVE 6707 S STEWART AVE 6716 S NORMAL BLVD 7040 S PRINCETON AVE 6842 S GREEN ST 6809 S EMERALD AVE 605 E 75TH ST 7125 S HALSTED ST 7125 S HALSTED ST | Owned by City | | PD 336 RT-4 RT-4 RT-4 RT-4 RT-5 RS-3 RS-3 RS-3 RS-3 RS-3 RT-4 RT-4 RT-4 RT-4 RT-4 RT-4 RT-4 RT-4 | 6 ENGLEWOOD 6 ENGLEWOOD 6 GREATER GRAND CROSSING 6 GREATER GRAND CROSSING 6 GREATER GRAND CROSSING 6 GREATER GRAND CROSSING 6 AUBURN GRESHAM 6 AUBURN GRESHAM 6 GREATER GRAND CROSSING 6 AUBURN GRESHAM 6 ENGLEWOOD 6 WEST ENGLEWOOD 6 GREATER GRAND CROSSING 6 ENGLEWOOD | Partially Verified Partially Verified Verified Unverified | |
| 20-21-129-024-0000 20-20-423-016-0000 20-28-213-016-0000 20-28-2125-016-0000 20-28-200-001-0000 20-28-200-001-0000 20-28-206-018-0000 20-28-206-018-0000 20-28-206-018-0000 20-21-306-022-0000 20-21-306-022-0000 20-21-308-0010-0000 20-21-308-010-0000 20-21-308-010-0000 20-21-308-010-0000 20-21-308-010-0000 20-21-218-010-0000 20-21-218-010-0000 20-21-218-010-0000 20-21-218-010-0000 20-21-218-010-0000 20-21-218-010-0000 20-21-218-010-0000 20-21-308-010-0000 20-21-308-010-0000 20-21-308-010-0000 20-21-308-010-0000 20-21-308-010-0000 20-21-308-010-0000 20-21-308-010-0000 20-21-308-010-0000 20-28-100-0000000 20-28-100-00000000 20-28-100-000000000000000000000000000000 | 6600 S PARNELL AVE 411 W 66TH ST 7439 S STEWART AVE 7400 S STEWART AVE 7400 S STEWART AVE 7601 S STEWART AVE 7603 S LOWE AVE 7515 S PERRY AVE 7575 S LOWE AVE 6808 S EMERALD AVE 1413 W 69TH ST 6934 S RACINE AVE 6723 S UNION AVE 6839 S UNION AVE 7633 S ADA ST 6615 S STEWART AVE 7625 S STEWART AVE 7625 S STEWART AVE 6707 S STEWART AVE 6625 S PERRY AVE 6716 S NORMAL BLVD 7040 S PRINCETON AVE 6842 S GREEN ST 6809 S EMERALD AVE 6605 S TSTEWART AVE 6715 S STEWART AVE 6716 S NORMAL BLVD 7040 S PRINCETON AVE 6842 S GREEN ST 6809 S EMERALD AVE 6715 S HALSTED ST 7125 S HALSTED ST 7125 S LOWE AVE 7100 S STEWART AVE | Owned by City | | PD 336 RT-4 RT-4 RT-4 RT-4 RT-4 RT-5 RS-3 RS-3 RS-3 RS-3 RT-4 RT-4 RT-4 RT-4 RT-4 RT-4 RT-4 RT-4 | 6 ENGLEWOOD 6 ENGLEWOOD 6 ENGLEMOOD 6 GREATER GRAND CROSSING 6 GREATER GRAND CROSSING 6 GREATER GRAND CROSSING 6 GREATER GRAND CROSSING 6 AUBURN GRESHAM 6 AUBURN GRESHAM 6 GREATER GRAND CROSSING 6 AUBURN GRESHAM 6 ENGLEWOOD 6 WEST ENGLEWOOD 6 GREATER GRAND CROSSING 6 ENGLEWOOD 6 ENGLEWOOD 6 ENGLEWOOD 6 ENGLEWOOD | Partially Verified Partially Verified Verified Unverified | 1/12/2017 |
| 20-21-129-024-0000 20-20-423-016-0000 20-28-213-016-0000 20-28-125-016-0000 20-28-200-001-0000 20-28-200-001-0000 20-28-206-018-0000 20-28-206-018-0000 20-28-306-018-0000 20-21-306-022-0000 20-20-319-006-0000 20-21-308-010-0000 20-21-308-010-0000 20-21-308-010-0000 20-21-308-010-0000 20-21-308-010-0000 20-21-308-010-0000 20-21-2140-0000 20-21-2140-0000 20-21-2140-0000 20-21-218-010-0000 20-21-218-010-0000 20-21-218-010-0000 20-21-308-010-0000 20-21-308-010-0000 20-21-308-010-0000 20-21-308-010-0000 20-21-308-010-0000 20-21-308-010-0000 20-21-308-010-0000 20-21-308-010-0000 20-21-308-010-0000 20-21-317-018-0000 20-22-31-018-0000 20-21-317-018-0000 20-21-317-018-0000 20-21-317-018-0000 20-22-31-028-0000 20-22-31-028-0000 | 6600 S PARNELL AVE 411 W 66TH ST 7439 S STEWART AVE 7400 S STEWART AVE 7400 S STEWART AVE 7601 S LOWE AVE 7835 S LOWE AVE 7835 S LOWE AVE 7835 S LOWE AVE 7835 S LOWE AVE 7836 S LOWE AVE 6808 S EMERALD AVE 1413 W 69TH ST 6934 S RACINE AVE 6723 S UNION AVE 6839 S UNION AVE 7633 S AND AST 6615 S STEWART AVE 7052 S STEWART AVE 7052 S STEWART AVE 6707 S STEWART AVE 6716 S NORMAL BLVD 7040 S PRINCETON AVE 6842 S GREEN ST 6809 S EMERALD AVE 6809 S EMERALD AVE 6809 S LOWE AVE 7100 S STEWART AVE 7125 S HALSTED ST 7125 S LOWE AVE 7100 S STEWART AVE 6842 S GREEN ST 6809 S EMERALD AVE 6858 S INDIANA AVE 6858 S INDIANA AVE 6658 S INDIANA AVE | Owned by City | | PD 336 RT-4 RT-4 RT-4 RT-4 RT-7 RT-9 RS-3 RS-3 RS-3 RS-3 RS-3 RT-4 RT-4 RT-4 RT-4 RT-4 RT-4 RT-4 RT-4 | 6 ENGLEWOOD 6 ENGLEWOOD 6 ENGLEWOOD 6 GREATER GRAND CROSSING 6 GREATER GRAND CROSSING 6 GREATER GRAND CROSSING 6 GREATER GRAND CROSSING 6 AUBURN GRESHAM 6 AUBURN GRESHAM 6 GREATER GRAND CROSSING 6 AUBURN GRESHAM 6 ENGLEWOOD 6 WEST ENGLEWOOD 6 GREATER GRAND CROSSING 6 ENGLEWOOD 6 ENGLEWOOD 6 ENGLEWOOD 6 ENGLEWOOD 6 ENGLEWOOD 6 GREATER GRAND CROSSING 6 ENGLEWOOD | Partially Verified Partially Verified Verified Unverified | 1/12/2017 |
| 20-21-129-024-0000 20-20-423-016-0000 20-28-125-016-0000 20-28-125-016-0000 20-28-125-016-0000 20-28-309-029-0000 20-28-324-012-0000 20-28-324-012-0000 20-28-317-015-0000 20-21-306-022-0000 20-21-306-022-0000 20-21-308-001-0000 20-21-308-001-0000 20-21-308-001-0000 20-21-308-001-0000 20-21-308-001-0000 20-21-308-001-0000 20-21-308-001-0000 20-21-308-0000 20-21-308-0000 20-21-308-0000 20-21-308-0000 20-21-308-0000 20-21-308-0000 20-21-308-0000 20-21-308-0000 20-21-308-0000 20-21-3108-0000 20-21-3108-0000 20-21-317-018-0000 20-22-308-0000 20-22-308-002-0000 20-22-308-002-0000 20-22-308-002-0000 20-22-310-20000 20-22-310-20000 20-22-310-20000 20-22-3108-0000 20-22-3108-0000 20-22-3108-0000 20-22-3108-0000 20-22-3108-0000 20-22-3108-0000 20-22-3108-0000 20-22-3108-0000 20-22-3108-0000 20-22-3108-0000 20-28-210-007-0000 | 6600 S PARNELL AVE 411 W 66TH ST 6951 S GREEN ST 7439 S STEWART AVE 7400 S STEWART AVE 7400 S STEWART AVE 7401 S STEWART AVE 7601 S LOWE AVE 7835 S LOWE AVE 6808 S EMERALD AVE 1413 W 69TH ST 6934 S RACINE AVE 6723 S UNION AVE 6839 S UNION AVE 6839 S UNION AVE 7033 S ADA ST 6748 S SANGAMON ST 6615 S STEWART AVE 7052 S STEWART AVE 6707 S STEWART AVE 6725 S PERRY AVE 6716 S NORMAL BLVD 7040 S PRINCETON AVE 6842 S GREEN ST 6809 S EMERALD AVE 6656 E 75TH ST 7125 S HALSTED ST 7152 S LOWE AVE 7100 S STEWART AVE 544 W 70TH ST 6858 S INDIANA AVE 6630 S HALSTED ST 7221 S PRINCETON AVE | Owned by City | | PD 336 RT-4 RT-4 RT-4 RT-4 RT-6 RT-9 RT-9 RT-9 RT-9 RT-9 RT-9 RT-9 RT-9 | 6 ENGLEWOOD 6 ENGLEWOOD 6 GREATER GRAND CROSSING 6 GREATER GRAND CROSSING 6 GREATER GRAND CROSSING 6 GREATER GRAND CROSSING 6 AUBURN GRESHAM 6 AUBURN GRESHAM 6 GREATER GRAND CROSSING 6 AUBURN GRESHAM 6 ENGLEWOOD 6 WEST ENGLEWOOD 6 WEST ENGLEWOOD 6 GREATER GRAND CROSSING 6 ENGLEWOOD 6 GREATER GRAND CROSSING 6 ENGLEWOOD 6 GREATER GRAND CROSSING 6 ENGLEWOOD 6 ENGLEWOOD 6 ENGLEWOOD 6 GREATER GRAND CROSSING 6 ENGLEWOOD 6 GREATER GRAND CROSSING 6 ENGLEWOOD 6 ENGLEWOOD 6 ENGLEWOOD 6 GREATER GRAND CROSSING | Partially Verified Partially Verified Verified Unverified Verified Verified Verified Verified Verified Verified Verified Verified Verified | 1/12/2017 - 1/13/1906 - 1/19/1999 - 1/19/1999 - 1/19/1999 - 1/19/1999 - 1/19/1999 - 1/19/1999 - 1/19/1999 - 1/19/1999 - 1/19/1999 - 1/19/1999 - 1/19/1999 - 1/19/1999 - 1/19/1999 - 1/19/1999 - 1/19/1999 - 1/19/1999 - 1/19/1999 - 1/19/1999 - 1/19/1999 - 1/19/1999 - 1/19/1999 - 1/19/1999 - 1/19/1999 - 1/19/1999 - 1/19/1999 - 1/19/1999 - 1/19/1999 - 1/19/1999 - 1/19/1999 - 1/19/1999 - 1/19/1999 - 1/19/1999 - 1/19/1999 - 1/19/1999 - 1/19/1999 - 1/19/1999 - 1/19/1999 - 1/19/1999 - 1/19/1999 - 1/19/1999 - 1/19/1999 - 1/19/1999 - 1/19/1999 - 1/19/1999 - 1/19/1999 - 1/19/1999 - 1/19/1999 - 1/19/1999 - 1/19/1999 - 1/19/1999 - 1/19/1999 - 1/19/1999 - 1/19/1999 - 1/19/1999 - 1/19/1999 - 1/19/1999 - 1/19/1999 - 1/19/1999 - 1/19/1999 - 1/19/1999 - 1/19/1999 - 1/19/1999 - 1/19/1999 - 1/19/1999 - 1/19/1999 - 1/19/1999 - 1/19/1999 - 1/19/1999 - 1/19/1999 - 1/19/1999 - 1/19/1999 - 1/19/1999 - 1/19/1999 - 1/19/1999 - 1/19/1999 - 1/19/1999 - 1/19/1999 - 1/19/1999 - 1/19/1999 - 1/19/1999 - 1/19/1999 - 1/19/1999 - 1/19/1999 - 1/19/1999 - 1/19/1999 - 1/19/1999 - 1/19/1999 - 1/19/1999 - 1/19/1999 - 1/19/1999 - 1/19/1999 - 1/19/1999 - 1/19/1999 - 1/19/1999 - 1/19/1999 - 1/19/1999 - 1/19/1999 - 1/19/1999 - 1/19/1999 - 1/19/1999 - 1/19/1999 - 1/19/1999 - 1/19/1999 - 1/19/1999 - 1/19/19/1999 - 1/19/19/1999 - 1/19/19/1999 - 1/19/19/1999 - 1/19/19/1999 - 1/19/19/1999 - 1/19/19/1999 - 1/19/19/1999 - 1/19/19/1999 - 1/19/19/1999 - 1/19/19/1999 - 1/19/19/1999 - 1/19/19/19/19/19/19/19/19/19/19/19/19/19 |
| 20-21-129-024-0000 20-20-423-016-0000 20-28-213-016-0000 20-28-2125-016-0000 20-28-200-001-0000 20-28-200-001-0000 20-28-324-012-0000 20-28-324-012-0000 20-28-319-006-0000 20-21-306-0022-0000 20-21-308-010-0000 20-21-308-010-0000 20-21-308-010-0000 20-21-308-010-0000 20-21-328-036-0000 20-21-328-036-0000 20-21-328-036-0000 20-21-328-036-0000 20-21-328-036-0000 20-21-328-036-0000 20-21-328-036-0000 20-21-328-036-0000 20-21-328-036-0000 20-21-328-036-0000 20-21-328-036-0000 20-21-318-010-0000 20-21-318-010-0000 20-21-318-010-0000 20-21-318-010-0000 20-21-318-010-0000 20-21-318-010-0000 20-28-107-023-0000 20-28-107-023-0000 20-22-318-023-0000 20-22-310-203-0000 20-28-107-023-0000 20-28-107-023-0000 20-28-107-023-0000 20-28-107-023-0000 20-28-107-003-0000 20-28-107-003-0000 20-28-107-003-0000 20-28-107-003-0000 20-28-107-003-0000 20-28-107-007-0000 20-28-107-007-0000 20-28-107-007-0000 | 6600 S PARNELL AVE 411 W 66TH ST 7439 S STEWART AVE 7400 S STEWART AVE 7400 S STEWART AVE 7501 S STEWART AVE 7501 S STEWART AVE 7502 S LOWE AVE 7515 PERRY AVE 7575 S LOWE AVE 7575 S LOWE AVE 6808 S EMERALD AVE 1413 W 69TH ST 6934 S RACINE AVE 6723 S UNION AVE 6839 S UNION AVE 6839 S UNION AVE 7633 S LOWE AVE 6733 S S LOWE AVE 6735 S STEWART AVE 6705 S STEWART AVE 6707 S STEWART AVE 6707 S STEWART AVE 6707 S STEWART AVE 6625 S PERRY AVE 6716 S NORMAL BLVD 7040 S PRINCETON AVE 6842 S GREEN ST 6809 S EMERALD AVE 605 E 75TH ST 7125 S LOWE AVE 7100 S STEWART AVE 6630 S S HALSTED ST 7152 S LOWE AVE 7100 S STEWART AVE 6630 S S HALSTED ST 7152 S LOWE AVE 7100 S STEWART AVE 6630 S S HALSTED ST 71221 S PRINCETON AVE 6630 S INDIANA AVE 6630 S HALSTED ST 7221 S PRINCETON AVE | Owned by City | | PD 336 RT-4 RT-4 RT-4 RT-4 RT-7 RT-9 RT-9 RT-9 RT-9 RT-9 RT-9 RT-9 RT-9 | 6 ENGLEWOOD 6 ENGLEWOOD 6 GREATER GRAND CROSSING 6 GREATER GRAND CROSSING 6 GREATER GRAND CROSSING 6 GREATER GRAND CROSSING 6 AUBURN GRESHAM 6 AUBURN GRESHAM 6 GREATER GRAND CROSSING 6 AUBURN GRESHAM 6 ENGLEWOOD 6 WEST ENGLEWOOD 6 GREATER GRAND CROSSING 6 ENGLEWOOD 6 GREATER GRAND CROSSING 6 ENGLEWOOD 6 ENGLEWOOD 6 GREATER GRAND CROSSING 6 ENGLEWOOD 6 GREATER GRAND CROSSING 6 ENGLEWOOD 6 GREATER GRAND CROSSING 6 ENGLEWOOD 6 GREATER GRAND CROSSING 6 GREATER GRAND CROSSING 6 GREATER GRAND CROSSING 6 GREATER GRAND CROSSING | Partially Verified Partially Verified Verified Unverified | 1/12/2017 - 1/12/2017 - 1/12/2017 - 3/19/1991 - 11/15/2011 - 1/3/1906 - 1/19/1999 - 1/19/1999 - 9/24/1963 - |
| 20-21-129-024-0000 20-20-423-016-0000 20-28-213-013-0000 20-28-125-016-0000 20-28-200-001-0000 20-28-309-029-0000 20-28-324-012-0000 20-28-324-012-0000 20-28-317-015-0000 20-21-306-0022-0000 20-21-306-0022-0000 20-21-308-006-0000 20-21-308-006-0000 20-21-308-006-0000 20-21-308-006-0000 20-21-308-006-0000 20-21-328-010-0000 20-21-328-010-0000 20-21-328-010-0000 20-21-328-0000 20-21-328-0000 20-21-304-0001 20-21-304-0000 20-21-304-0000 20-21-304-0000 20-21-307-005-0000 20-21-307-005-0000 20-21-317-018-0000 20-21-317-018-0000 20-21-317-018-0000 20-28-107-023-0000 20-28-107-023-0000 20-28-210-003-0000 20-28-210-0000 20-28-210-0000 20-28-210-0000 20-28-210-0000 20-28-210-0000 20-28-210-0000 20-28-210-0000 20-28-210-0000 20-28-210-0000 20-28-210-0000 20-28-210-00000 20-28-210-00000 20-28-210-0000000 20-28-210-000000000000000000000000000000 | 6600 S PARNELL AVE 411 W 66TH ST 7439 S STEWART AVE 7400 S STEWART AVE 7400 S STEWART AVE 7401 S STEWART AVE 7640 S LOWE AVE 7535 S LOWE AVE 7535 S LOWE AVE 7535 S LOWE AVE 7535 S LOWE AVE 6808 S EMERALD AVE 1413 W 69TH ST 6934 S RACINE AVE 6723 S UNION AVE 6839 S UNION AVE 7633 S SANGAMON ST 6615 S STEWART AVE 7052 S STEWART AVE 7052 S STEWART AVE 6707 S STEWART AVE 6625 S PERRY AVE 6716 S NORMAL BLUD 7040 S PRINCETON AVE 6842 S GREEN ST 6809 S EMERALD AVE 6842 S GREEN ST 7125 S LOWE AVE 7100 S STEWART AVE 544 W 70TH ST 6858 S INDIANA AVE 6630 S HALSTED ST 7221 S PRINCETON AVE 6690S S PERRY AVE 527 W 66TH ST | Owned by City | | PD 336 RT-4 RT-4 RT-4 RT-4 RT-6 RT-9 RT-9 RT-9 RT-9 RT-9 RT-9 RT-9 RT-9 | 6 ENGLEWOOD 6 ENGLEWOOD 6 ENGLEWOOD 6 GREATER GRAND CROSSING 6 GREATER GRAND CROSSING 6 GREATER GRAND CROSSING 6 GREATER GRAND CROSSING 6 AUBURN GRESHAM 6 AUBURN GRESHAM 6 ENGLEWOOD 6 WEST ENGLEWOOD 6 WEST ENGLEWOOD 6 WEST ENGLEWOOD 6 GREATER GRAND CROSSING | Partially Verified Partially Verified Verified Unverified Verified | 1/12/2017 |
| 20-21-129-024-0000 20-20-423-016-0000 20-28-125-016-0000 20-28-125-016-0000 20-28-200-001-0000 20-28-320-001-0000 20-28-324-012-0000 20-28-324-012-0000 20-28-317-015-0000 20-21-306-0022-0000 20-21-306-0022-0000 20-21-308-000-0000 20-21-308-006-0000 20-21-308-006-0000 20-21-308-006-0000 20-21-308-006-0000 20-21-308-006-0000 20-21-308-006-0000 20-21-308-006-0000 20-21-308-006-0000 20-21-328-010-0000 20-21-328-010-0000 20-21-304-001-0000 20-21-304-001-0000 20-21-304-001-0000 20-21-304-0000 20-21-3104-0000 20-21-3107-005-0000 20-28-102-034-0000 20-28-107-023-0000 20-28-1107-023-0000 20-28-1107-023-0000 20-28-110-007-0000 20-28-110-007-0000 20-28-110-007-0000 20-28-110-007-0000 20-28-110-007-0000 20-28-110-007-0000 20-28-110-007-0000 20-28-110-007-0000 20-28-110-007-0000 20-28-110-007-0000 20-28-110-007-0000 20-28-110-007-0000 20-28-110-007-0000 20-28-211-007-0000 20-28-211-007-0000 20-28-211-007-0000 | 6600 S PARNELL AVE 411 W 66TH ST 6951 S GREEN ST 7439 S STEWART AVE 7400 S STEWART AVE 7400 S STEWART AVE 7401 S STEWART AVE 7601 S LOWE AVE 7835 S LOWE AVE 6808 S EMERALD AVE 1413 W 69TH ST 6934 S RACINE AVE 6723 S UNION AVE 6839 S UNION AVE 6839 S UNION AVE 7033 S ADA ST 6748 S SANGAMON ST 6615 S STEWART AVE 7052 S STEWART AVE 6725 S PERRY AVE 6716 S NORMAL BLVD 7040 S PRINCETON AVE 6842 S GREEN ST 6809 S EMERALD AVE 6605 E 75TH ST 7125 S HALSTED ST 7125 S HALSTED ST 7152 S LOWE AVE 7400 S PERRY AVE 6544 W 70TH ST 6858 S INDIANA AVE 6630 S HALSTED ST 7221 S PRINCETON AVE 6630 S PARST AVE 6630 S HALSTED ST 7221 S PRINCETON AVE 6630 S HALSTED ST 7221 S PRINCETON AVE 6630 S PERRY AVE 6630 S PERRY AVE 6746 S PERRY AVE 6759 S PERRY AVE 6759 S PERRY AVE 6750 S PERRY AVE 6750 S PERRY AVE 6750 S PERRY AVE | Owned by City | | PD 336 RT-4 RT-4 RT-4 RT-4 RT-7 RT-8 RS-3 RS-3 RS-3 RS-3 RS-3 RS-4 RT-4 RT-4 RS-3 RS-3 RT-4 RT-4 RT-4 RT-4 RT-4 RT-4 RT-4 RT-4 | 6 ENGLEWOOD 6 ENGLEWOOD 6 GREATER GRAND CROSSING 6 GREATER GRAND CROSSING 6 GREATER GRAND CROSSING 6 GREATER GRAND CROSSING 6 AUBURN GRESHAM 6 AUBURN GRESHAM 6 GREATER GRAND CROSSING 6 AUBURN GRESHAM 6 ENGLEWOOD 6 WEST ENGLEWOOD 6 WEST ENGLEWOOD 6 GREATER GRAND CROSSING 6 ENGLEWOOD 6 GREATER GRAND CROSSING | Partially Verified Partially Verified Verified Unverified Verified | 1/12/2017 |
| 20-21-129-024-0000 20-20-423-016-0000 20-28-213-016-0000 20-28-125-016-0000 20-28-200-001-0000 20-28-200-001-0000 20-28-324-012-0000 20-28-324-012-0000 20-28-319-015-0000 20-21-306-022-0000 20-21-308-010-0000 20-21-308-010-0000 20-21-308-010-0000 20-21-308-010-0000 20-21-328-036-0000 20-21-328-036-0000 20-21-328-036-0000 20-21-328-036-0000 20-21-400-0010-0000 20-21-400-0010-0000 20-21-400-0010-0000 20-21-400-0010-0000 20-21-310-0000 20-21-310-0000 20-21-310-0000 20-21-310-0000 20-21-310-0000 20-21-310-0000 20-21-317-018-0000 20-28-107-023-0000 20-28-107-023-0000 20-28-107-023-0000 20-28-110-203-0000 20-28-110-203-0000 20-28-110-203-0000 20-28-110-203-0000 20-28-110-203-0000 20-28-110-203-0000 20-28-110-203-0000 20-28-110-20000 20-28-110-20000 20-28-110-00000 20-28-110-0000 20-28-110-0000 20-28-110-0000 20-28-110-0000 20-28-110-0000 20-28-110-0000 20-28-110-0000 | 6600 S PARNELL AVE 411 W 66TH ST 7439 S STEWART AVE 7400 S STEWART AVE 7400 S STEWART AVE 7501 S STEWART AVE 7603 S LOWE AVE 7835 S LOWE AVE 7575 S LOWE AVE 7575 S LOWE AVE 6808 S EMERALD AVE 1413 W 69TH ST 6934 S RACINE AVE 6723 S UNION AVE 6839 S UNION AVE 6839 S UNION AVE 6839 S UNION AVE 6839 S UNION AVE 6733 S S STEWART AVE 6707 S STEWART AVE 6716 S NORMAL BLVD 7040 S PRINCETON AVE 6842 S GREEN ST 6809 S EMERALD AVE 6809 S EMERALD AVE 6755 S HALSTED ST 7125 S LOWE AVE 7100 S STEWART AVE 6630 S S HALSTED ST 7125 S LOWE AVE 7100 S STEWART AVE 6630 S HALSTED ST 7121 S PRINCETON AVE 6638 S INDIANA AVE 6630 S INDIANA AVE 6630 S INDIANA AVE 6630 S INDIANA AVE 6630 S HALSTED ST 7121 S PRINCETON AVE 6630 S INDIANA AVE 6630 S HALSTED ST 7221 S PRINCETON AVE 6630 S HALSTED ST 7221 S PRINCETON AVE 6630 S PRINCETON AVE 6630 S HALSTED ST 7231 S PRINCETON AVE 6630 S PRINCETO | Owned by City | | PD 336 RT-4 RT-4 RT-4 RT-4 RT-7 RT-9 RT-9 RT-9 RT-9 RT-9 RT-9 RT-9 RT-9 | 6 ENGLEWOOD 6 ENGLEWOOD 6 GREATER GRAND CROSSING 6 GREATER GRAND CROSSING 6 GREATER GRAND CROSSING 6 GREATER GRAND CROSSING 6 AUBURN GRESHAM 6 AUBURN GRESHAM 6 GREATER GRAND CROSSING 6 AUBURN GRESHAM 6 ENGLEWOOD 6 WEST ENGLEWOOD 6 GREATER GRAND CROSSING 6 ENGLEWOOD 6 GREATER GRAND CROSSING 6 ENGLEWOOD 6 ENGLEWOOD 6 GREATER GRAND CROSSING 6 ENGLEWOOD 6 ENGLEWOOD 6 GREATER GRAND CROSSING 6 ENGLEWOOD 6 GREATER GRAND CROSSING 6 GREATER GRAND CROSSING 6 ENGLEWOOD | Partially Verified Partially Verified Verified Unverified Verified | 1/12/2017 |
| 20-21-129-024-0000 20-20-423-016-0000 20-28-125-016-0000 20-28-125-016-0000 20-28-200-001-0000 20-28-320-001-0000 20-28-324-012-0000 20-28-324-012-0000 20-28-317-015-0000 20-21-306-0022-0000 20-21-306-0022-0000 20-21-308-000-0000 20-21-308-006-0000 20-21-308-006-0000 20-21-308-006-0000 20-21-308-006-0000 20-21-308-006-0000 20-21-308-006-0000 20-21-308-006-0000 20-21-308-006-0000 20-21-328-010-0000 20-21-328-010-0000 20-21-304-001-0000 20-21-304-001-0000 20-21-304-001-0000 20-21-304-0000 20-21-3104-0000 20-21-3107-005-0000 20-28-102-034-0000 20-28-107-023-0000 20-28-1107-023-0000 20-28-1107-023-0000 20-28-110-007-0000 20-28-110-007-0000 20-28-110-007-0000 20-28-110-007-0000 20-28-110-007-0000 20-28-110-007-0000 20-28-110-007-0000 20-28-110-007-0000 20-28-110-007-0000 20-28-110-007-0000 20-28-110-007-0000 20-28-110-007-0000 20-28-110-007-0000 20-28-211-007-0000 20-28-211-007-0000 20-28-211-007-0000 | 6600 S PARNELL AVE 411 W 66TH ST 6951 S GREEN ST 7439 S STEWART AVE 7400 S STEWART AVE 7400 S STEWART AVE 7401 S STEWART AVE 7601 S LOWE AVE 7835 S LOWE AVE 6808 S EMERALD AVE 1413 W 69TH ST 6934 S RACINE AVE 6723 S UNION AVE 6839 S UNION AVE 6839 S UNION AVE 7033 S ADA ST 6748 S SANGAMON ST 6615 S STEWART AVE 7052 S STEWART AVE 6725 S PERRY AVE 6716 S NORMAL BLVD 7040 S PRINCETON AVE 6842 S GREEN ST 6809 S EMERALD AVE 6605 E 75TH ST 7125 S HALSTED ST 7125 S HALSTED ST 7152 S LOWE AVE 7400 S PERRY AVE 6544 W 70TH ST 6858 S INDIANA AVE 6630 S HALSTED ST 7221 S PRINCETON AVE 6630 S PARST AVE 6630 S HALSTED ST 7221 S PRINCETON AVE 6630 S HALSTED ST 7221 S PRINCETON AVE 6630 S PERRY AVE 6630 S PERRY AVE 6746 S PERRY AVE 6759 S PERRY AVE 6759 S PERRY AVE 6750 S PERRY AVE 6750 S PERRY AVE 6750 S PERRY AVE | Owned by City | | PD 336 RT-4 RT-4 RT-4 RT-4 RT-7 RT-8 RS-3 RS-3 RS-3 RS-3 RS-3 RS-4 RT-4 RT-4 RS-3 RS-3 RT-4 RT-4 RT-4 RT-4 RT-4 RT-4 RT-4 RT-4 | 6 ENGLEWOOD 6 ENGLEWOOD 6 GREATER GRAND CROSSING 6 GREATER GRAND CROSSING 6 GREATER GRAND CROSSING 6 GREATER GRAND CROSSING 6 AUBURN GRESHAM 6 AUBURN GRESHAM 6 GREATER GRAND CROSSING 6 AUBURN GRESHAM 6 ENGLEWOOD 6 WEST ENGLEWOOD 6 WEST ENGLEWOOD 6 GREATER GRAND CROSSING 6 ENGLEWOOD 6 GREATER GRAND CROSSING | Partially Verified Partially Verified Verified Unverified Verified | 1/12/2017 |

| 20-29-209-004-0000 | 7207 S MAY ST | Owned by City | - | RT-4 | 6 ENGLEWOOD | Unverified | - |
|--------------------|--------------------------|---------------|---|------|--------------------------|--------------------|--------------|
| 20-27-205-016-0000 | 7151 S CHAMPLAIN AVE | Owned by City | - | RS-3 | 6 GREATER GRAND CROSSING | Unverified | |
| 20-28-310-014-0000 | 7645 S LOWE AVE | Owned by City | - | RS-3 | 6 AUBURN GRESHAM | Unverified | - |
| 20-28-310-015-0000 | 7647 S LOWE AVE | Owned by City | - | RT-4 | 6 AUBURN GRESHAM | Unverified | _ |
| 20-27-214-013-0000 | 7233 S LANGLEY AVE | Owned by City | _ | RS-3 | 6 GREATER GRAND CROSSING | Verified | 4/1/2008 - |
| 20-28-205-002-0000 | 7155 S VINCENNES AVE | Owned by City | _ | C1-2 | 6 GREATER GRAND CROSSING | Unverified | |
| 20-29-104-018-0000 | 1237 W 71ST ST | | | RS-3 | 6 WEST ENGLEWOOD | Unverified | |
| | | Owned by City | - | | | | - |
| 20-28-317-014-0000 | 7753 S LOWE AVE | Owned by City | - | RT-4 | 6 AUBURN GRESHAM | Unverified | - |
| 20-29-114-049-0000 | 7202 S RACINE AVE | Owned by City | - | B1-1 | 6 WEST ENGLEWOOD | Unverified | - |
| 20-21-319-003-0000 | 6909 S NORMAL BLVD | Owned by City | - | B3-2 | 6 ENGLEWOOD | Unverified | - |
| 20-34-303-039-0000 | 8338 S PRAIRIE AVE | Owned by City | - | RS-2 | 6 CHATHAM | Verified | 7/19/2017 - |
| 20-20-323-025-0000 | 6930 S RACINE AVE | Owned by City | - | B1-1 | 6 WEST ENGLEWOOD | Unverified | - |
| 20-21-310-028-0000 | 6822 S NORMAL BLVD | Owned by City | - | RT-4 | 6 ENGLEWOOD | Unverified | - |
| 20-20-430-027-0000 | 7044 S GREEN ST | Owned by City | - | RT-4 | 6 ENGLEWOOD | Unverified | - |
| 20-21-218-020-0000 | 102 W MARQUETTE RD | Owned by City | _ | RS-3 | 6 GREATER GRAND CROSSING | Unverified | |
| 20-20-407-042-0000 | 6754 S HALSTED ST | | | B3-2 | 6 ENGLEWOOD | Unverified | |
| | | Owned by City | - | | | | |
| 20-22-315-002-0000 | 6905 S INDIANA AVE | Owned by City | - | B3-1 | 6 GREATER GRAND CROSSING | Unverified | - |
| 20-21-303-012-0000 | 6656 S PARNELL AVE | Owned by City | - | RT-4 | 6 ENGLEWOOD | Unverified | - |
| 20-21-304-012-0000 | 6747 S PARNELL AVE | Owned by City | - | RT-4 | 6 ENGLEWOOD | Unverified | - |
| 20-27-214-031-0000 | 7226 S EVANS AVE | Owned by City | - | RS-3 | 6 GREATER GRAND CROSSING | Unverified | - |
| 20-27-215-038-0000 | 7258 S COTTAGE GROVE AVE | Owned by City | - | C1-2 | 6 GREATER GRAND CROSSING | Unverified | - |
| 20-22-421-011-0000 | 7027 S EBERHART AVE | Owned by City | - | RS-3 | 6 GREATER GRAND CROSSING | Unverified | - |
| 20-21-425-004-0000 | 7009 S VINCENNES AVE | Owned by City | _ | RS-3 | 6 GREATER GRAND CROSSING | Unverified | - |
| 20-28-100-010-0000 | 7127 S HALSTED ST | Owned by City | _ | B1-2 | 6 ENGLEWOOD | Unverified | |
| 20-20-229-040-0000 | 908 W MARQUETTE RD | | | RS-3 | 6 ENGLEWOOD | Unverified | |
| | | Owned by City | - | | | | |
| 20-20-231-031-0000 | 6638 S HALSTED ST | Owned by City | - | B3-2 | 6 ENGLEWOOD | Unverified | - |
| 20-20-228-012-0000 | 6631 S MORGAN ST | Owned by City | - | RS-3 | 6 ENGLEWOOD | Unverified | - |
| 20-20-220-033-0000 | 6520 S SANGAMON ST | Owned by City | - | RS-3 | 6 ENGLEWOOD | Unverified | - |
| 20-20-222-027-0000 | 6512 S GREEN ST | Owned by City | - | RS-3 | 6 ENGLEWOOD | Unverified | - |
| 20-20-221-001-0000 | 6501 S SANGAMON ST | Owned by City | - | RS-3 | 6 ENGLEWOOD | Unverified | |
| 20-20-218-007-0000 | 6515 S ABERDEEN ST | Owned by City | - | RS-3 | 6 ENGLEWOOD | Verified | 6/12/2000 - |
| 20-21-321-001-0000 | 7003 S HALSTED ST | Owned by City | | B1-2 | 6 ENGLEWOOD | Verified | 8/4/1976 - |
| 20-21-321-001-0000 | 529 W 66TH PL | Owned by City | - | RT-4 | 6 ENGLEWOOD | Partially Verified | 8/4/13/0 |
| | | | - | | | | |
| 20-28-109-039-0000 | 7248 S UNION AVE | Owned by City | - | RS-3 | 6 ENGLEWOOD | Verified | 10/10/2007 - |
| 20-28-208-019-0000 | 7200 S HARVARD AVE | Owned by City | - | RT-4 | 6 GREATER GRAND CROSSING | Verified | 5/18/1995 - |
| 20-20-219-029-0000 | 6518 S MORGAN ST | Owned by City | - | RS-3 | 6 ENGLEWOOD | Unverified | - |
| 20-21-321-026-0000 | 7022 S EMERALD AVE | Owned by City | - | RS-3 | 6 ENGLEWOOD | Verified | 3/6/2018 - |
| 20-28-223-015-0000 | 7447 S STEWART AVE | Owned by City | - | B3-2 | 6 GREATER GRAND CROSSING | Unverified | - |
| 20-28-108-022-0000 | 7202 S EMERALD AVE | Owned by City | _ | RS-3 | 6 ENGLEWOOD | Unverified | - |
| 20-28-123-001-0000 | 7401 S PARNELL AVE | Owned by City | _ | RS-3 | 6 ENGLEWOOD | Unverified | |
| | | | | | | Unverified | |
| 20-28-123-006-0000 | 7421 S PARNELL AVE | Owned by City | - | RS-3 | 6 ENGLEWOOD | | - |
| 20-28-123-013-0000 | 7449 S PARNELL AVE | Owned by City | - | RS-3 | 6 ENGLEWOOD | Unverified | - |
| 20-27-205-022-0000 | 7116 S LANGLEY AVE | Owned by City | - | RS-3 | 6 GREATER GRAND CROSSING | Unverified | - |
| 20-28-209-007-0000 | 7225 S HARVARD AVE | Owned by City | - | RM-5 | 6 GREATER GRAND CROSSING | Unverified | - |
| 20-21-319-035-0000 | 6952 S EGGLESTON AVE | Owned by City | - | RT-4 | 6 ENGLEWOOD | Unverified | - |
| 20-21-308-029-0000 | 6850 S LOWE AVE | Owned by City | - | RT-4 | 6 ENGLEWOOD | Unverified | - |
| 20-21-327-004-0000 | 7013 S NORMAL BLVD | Owned by City | - | RT-4 | 6 ENGLEWOOD | Unverified | _ |
| 20-21-327-030-0000 | 7038 S EGGLESTON AVE | Owned by City | _ | RT-4 | 6 ENGLEWOOD | Unverified | _ |
| 20-21-301-029-0000 | 714 W 68TH ST | Owned by City | _ | RT-4 | 6 ENGLEWOOD | Unverified | |
| | | | | | | | |
| 20-20-406-036-0000 | 6736 S GREEN ST | Owned by City | - | RS-3 | 6 ENGLEWOOD | Unverified | - |
| 20-20-413-026-0000 | 6808 S PEORIA ST | Owned by City | - | RS-3 | 6 ENGLEWOOD | Unverified | - |
| 20-21-306-025-0000 | 6814 S EMERALD AVE | Owned by City | - | RT-4 | 6 ENGLEWOOD | Unverified | - |
| 20-21-421-002-0000 | 7029 S PRINCETON AVE | Owned by City | - | RT-4 | 6 GREATER GRAND CROSSING | Unverified | - |
| 20-21-307-026-0000 | 6830 S UNION AVE | Owned by City | - | RT-4 | 6 ENGLEWOOD | Unverified | - |
| 20-21-307-032-0000 | 700 W 69TH ST | Owned by City | - | B3-2 | 6 ENGLEWOOD | Unverified | - |
| 20-20-416-026-0000 | 6930 S MAY ST | Owned by City | - | RS-3 | 6 ENGLEWOOD | Unverified | - |
| 20-20-416-034-0000 | 6956 S MAY ST | Owned by City | _ | RS-3 | 6 ENGLEWOOD | Unverified | _ |
| 20-21-422-026-0000 | 7050 S WENTWORTH AVE | Owned by City | _ | RT-4 | 6 GREATER GRAND CROSSING | Unverified | |
| 20-20-227-022-0000 | 6610 S MORGAN ST | Owned by City | | RS-3 | 6 ENGLEWOOD | Unverified | |
| | | | | | | | |
| 20-27-231-023-0000 | 7428 S COTTAGE GROVE AVE | Owned by City | - | B3-2 | 6 GREATER GRAND CROSSING | Unverified | - |
| 20-21-424-014-0000 | 7016 S VINCENNES AVE | Owned by City | - | B1-1 | 6 GREATER GRAND CROSSING | Unverified | - |
| 20-27-403-002-0000 | 537 E 75TH ST | Owned by City | - | B1-1 | 6 GREATER GRAND CROSSING | Unverified | - |
| 20-27-427-046-0000 | 544 E 79TH ST | Owned by City | - | B3-2 | 6 GREATER GRAND CROSSING | Unverified | - |
| 20-27-427-018-0000 | 7845 S RHODES AVE | Owned by City | - | RS-2 | 6 GREATER GRAND CROSSING | Verified | 2/1/1995 - |
| 20-21-313-013-0000 | 6937 S HALSTED ST | Owned by City | - | B1-2 | 6 ENGLEWOOD | Unverified | - |
| 20-21-124-028-0000 | 710 W MARQUETTE RD | Owned by City | - | RT-4 | 6 ENGLEWOOD | Unverified | - |
| 20-21-125-034-0000 | 6636 S LOWE AVE | Owned by City | _ | RT-4 | 6 ENGLEWOOD | Unverified | |
| 20-20-231-029-0000 | 6632 S HALSTED ST | Owned by City | _ | B3-2 | 6 ENGLEWOOD | Unverified | _ |
| | | | - | | | | |
| 20-21-126-032-0000 | 6634 S PARNELL AVE | Owned by City | - | RT-4 | 6 ENGLEWOOD | Unverified | - |
| 20-21-126-030-0000 | 6632 S PARNELL AVE | Owned by City | - | RT-4 | 6 ENGLEWOOD | Unverified | - |
| 20-21-125-005-0000 | 659 W 66TH ST | Owned by City | - | RT-4 | 6 ENGLEWOOD | Unverified | |
| 20-28-105-001-0000 | 7107 S PARNELL AVE | Owned by City | Υ | RT-4 | 6 ENGLEWOOD | Partially Verified | - |
| 20-27-212-001-0000 | 7201 S ST LAWRENCE AVE | Owned by City | - | RS-3 | 6 GREATER GRAND CROSSING | Verified | 10/16/2000 - |
| 20-28-104-012-0000 | 7150 S PARNELL AVE | Owned by City | - | M1-2 | 6 ENGLEWOOD | Verified | 1/28/1999 - |
| 20-20-426-021-0000 | 1033 W 70TH ST | Owned by City | - | RS-3 | 6 ENGLEWOOD | Verified | 7/19/2007 - |
| 20-21-126-027-0000 | 6620 S PARNELL AVE | Owned by City | - | RT-4 | 6 ENGLEWOOD | Partially Verified | |
| 20-28-217-023-0000 | 7336 S PRINCETON AVE | Owned by City | _ | RT-4 | 6 GREATER GRAND CROSSING | Unverified | _ |
| 20-28-301-031-0000 | 7546 S UNION AVE | | - | RS-3 | 6 ENGLEWOOD | Unverified | - |
| | | Owned by City | - | | | | |
| 20-28-110-002-0000 | 7207 S UNION AVE | Owned by City | - | RS-3 | 6 ENGLEWOOD | Unverified | - |
| 20-28-110-018-0000 | 7251 S UNION AVE | Owned by City | - | RS-3 | 6 ENGLEWOOD | Unverified | - |
| 20-28-116-001-0000 | 7303 S LOWE AVE | Owned by City | - | RS-3 | 6 ENGLEWOOD | Unverified | - |
| 20-28-202-004-0000 | 7109 S PRINCETON AVE | Owned by City | - | RT-4 | 6 GREATER GRAND CROSSING | Unverified | |
| 20-28-308-011-0000 | 7643 S EMERALD AVE | Owned by City | - | RS-3 | 6 AUBURN GRESHAM | Unverified | - |
| 20-27-205-025-0000 | 7122 S LANGLEY AVE | Owned by City | | RS-3 | 6 GREATER GRAND CROSSING | Unverified | _ |
| 20-27-203-023-0000 | 7141 S LANGLEY AVE | Owned by City | - | RS-3 | 6 GREATER GRAND CROSSING | Unverified | |
| | | | | | | | - |
| 20-27-206-012-0000 | 7153 S LANGLEY AVE | Owned by City | - | RS-3 | 6 GREATER GRAND CROSSING | Unverified | - |
| 20-28-324-011-0000 | 7833 S LOWE AVE | Owned by City | - | RS-3 | 6 AUBURN GRESHAM | Unverified | - |
| 20-27-214-001-0000 | 7201 S LANGLEY AVE | Owned by City | - | RS-3 | 6 GREATER GRAND CROSSING | Unverified | |
| 20-28-206-013-0000 | 7139 S PERRY AVE | Owned by City | - | RS-3 | 6 GREATER GRAND CROSSING | Unverified | - |
| 20-28-210-029-0000 | 7254 S YALE AVE | Owned by City | - | RT-4 | 6 GREATER GRAND CROSSING | Unverified | |
| 20-20-405-002-0000 | 6705 S SANGAMON ST | Owned by City | - | RS-3 | 6 ENGLEWOOD | Unverified | - |
| 20-21-324-031-0000 | 7032 S WALLACE ST | Owned by City | | RS-3 | 6 ENGLEWOOD | Unverified | _ |
| 20-20-319-007-0000 | 1411 W 69TH ST | Owned by City | _ | RS-3 | 6 WEST ENGLEWOOD | Unverified | - |
| 20-21-308-027-0000 | 6848 S LOWE AVE | Owned by City | _ | RT-4 | 6 ENGLEWOOD | Unverified | |
| | | | - | B3-2 | | | |
| 20-21-308-028-0000 | 622 W 69TH ST | Owned by City | - | | 6 ENGLEWOOD | Unverified | |
| 20-21-310-031-0000 | 6830 S NORMAL BLVD | Owned by City | - | RT-4 | 6 ENGLEWOOD | Unverified | - |
| 20-21-315-026-0000 | 6902 S LOWE AVE | Owned by City | - | B3-2 | 6 ENGLEWOOD | Unverified | - |
| 20-21-302-016-0000 | 6747 S UNION AVE | Owned by City | - | RT-4 | 6 ENGLEWOOD | Unverified | - |
| 20-20-407-038-0000 | 6742 S HALSTED ST | Owned by City | - | B3-2 | 6 ENGLEWOOD | Unverified | - |
| 20-20-407-039-0000 | 6746 S HALSTED ST | Owned by City | - | B3-2 | 6 ENGLEWOOD | Unverified | |
| 20-20-407-041-0000 | 6752 S HALSTED ST | Owned by City | - | B3-2 | 6 ENGLEWOOD | Unverified | - |
| | | | | | | | |
| | | | | | | | |

| 20-20-413-021-0000 | 918 W 69TH ST | Owned by City | - | RS-3 | 6 ENGLEWOOD | Unverified | - |
|------------------------------------------|------------------------------------------------|--------------------------------|---|--------------|------------------------------------------------------|----------------------------------|--------------|
| 20-21-420-030-0000 | 7046 S PRINCETON AVE | Owned by City | - | RT-4 | 6 GREATER GRAND CROSSING | Unverified | - |
| 20-20-415-022-0000 | 6855 S GREEN ST | Owned by City | - | RS-3 | 6 ENGLEWOOD | Unverified | - |
| 20-20-419-002-0000 20-27-215-020-0000 | 1023 W 69TH ST 7208 S COTTAGE GROVE AVE | Owned by City | - | RS-3 M1-2 | 6 ENGLEWOOD 6 GREATER GRAND CROSSING | Unverified Unverified | |
| | | Owned by City | - | | | | |
| 20-27-215-021-0000 20-27-221-039-0000 | 7212 S COTTAGE GROVE AVE 7348 S LANGLEY AVE | Owned by City Owned by City | - | C1-2 RS-3 | 6 GREATER GRAND CROSSING 6 GREATER GRAND CROSSING | Unverified Unverified | |
| 20-27-231-024-0000 | 7430 S COTTAGE GROVE AVE | Owned by City | _ | B3-2 | 6 GREATER GRAND CROSSING | Unverified | |
| 20-21-425-001-0000 | 7001 S VINCENNES AVE | Owned by City | _ | B3-3 | 6 GREATER GRAND CROSSING | Unverified | _ |
| 20-20-227-024-0000 | 6618 S MORGAN ST | Owned by City | | RS-3 | 6 ENGLEWOOD | Unverified | _ |
| 20-20-419-039-0000 | 6934 S MORGAN ST | Owned by City | - | RT-4 | 6 ENGLEWOOD | Unverified | |
| 20-20-430-010-0000 | 7031 S PEORIA ST | Owned by City | - | RT-4 | 6 ENGLEWOOD | Unverified | - |
| 20-29-209-005-0000 | 7209 S MAY ST | Owned by City | - | RT-4 | 6 ENGLEWOOD | Unverified | |
| 20-20-413-022-0000 | 916 W 69TH ST | Owned by City | - | RS-3 | 6 ENGLEWOOD | Unverified | |
| 20-20-231-030-0000 | 6636 S HALSTED ST | Owned by City | - | B3-2 | 6 ENGLEWOOD | Unverified | - |
| 20-20-230-028-0000 | 6626 S GREEN ST | Owned by City | - | RS-3 | 6 ENGLEWOOD | Unverified | - |
| 20-20-230-018-0000 | 6600 S GREEN ST | Owned by City | - | RS-3 | 6 ENGLEWOOD | Unverified | - |
| 20-20-221-021-0000 | 6545 S SANGAMON ST | Owned by City | - | RS-3 | 6 ENGLEWOOD | Unverified | - |
| 20-28-203-023-0000 | 7146 S WENTWORTH AVE | Owned by City | - | RT-4 | 6 GREATER GRAND CROSSING | Partially Verified | 3/24/1972 - |
| 20-21-416-001-0000 | 6903 S PERRY AVE | Owned by City | - | C1-2 | 6 GREATER GRAND CROSSING | Verified | 9/24/1963 - |
| 20-29-206-032-0000 | 7128 S GREEN ST | Owned by City | - | RS-3 | 6 ENGLEWOOD | Verified | 7/31/1992 - |
| 20-21-316-022-0000 | 6922 S WALLACE ST | Owned by City | - | RS-3 | 6 ENGLEWOOD | Partially Verified | 3/19/1960 - |
| 20-21-416-003-0000 20-28-218-007-0000 | 6907 S PERRY AVE 7325 S PRINCETON AVE | Owned by City Owned by City | - | RS-3 RT-4 | 6 GREATER GRAND CROSSING 6 GREATER GRAND CROSSING | Verified Unverified | 10/6/1995 - |
| 20-28-117-012-0000 | 414 W 74TH ST | Owned by City | - | RT-4 | 6 ENGLEWOOD | Unverified | - |
| 20-28-117-012-0000 | 7401 S EGGLESTON AVE | Owned by City | - | RT-4 | 6 GREATER GRAND CROSSING | Unverified | - |
| 20-28-304-005-0000 | 7517 S PARNELL AVE | Owned by City | - | RS-3 | 6 GREATER GRAND CROSSING | Unverified | |
| 20-28-324-010-0000 | 7831 S LOWE AVE | Owned by City | _ | RS-3 | 6 AUBURN GRESHAM | Unverified | |
| 20-27-212-047-0000 | 615 E 72ND ST | Owned by City | _ | RS-3 | 6 GREATER GRAND CROSSING | Unverified | _ |
| 20-28-208-017-0000 | 7255 S STEWART AVE | Owned by City | - | RT-4 | 6 GREATER GRAND CROSSING | Unverified | _ |
| 20-28-210-019-0000 | 7210 S YALE AVE | Owned by City | - | RT-4 | 6 GREATER GRAND CROSSING | Unverified | _ |
| 20-28-210-025-0000 | 7240 S YALE AVE | Owned by City | - | RT-4 | 6 GREATER GRAND CROSSING | Unverified | |
| 20-28-213-021-0000 | 7240 S PERRY AVE | Owned by City | - | RS-3 | 6 GREATER GRAND CROSSING | Verified | 11/14/1997 - |
| 20-28-213-024-0000 | 7250 S PERRY AVE | Owned by City | - | RS-3 | 6 GREATER GRAND CROSSING | Unverified | |
| 20-20-323-040-0000 | 6908 S RACINE AVE | Owned by City | - | B1-1 | 6 WEST ENGLEWOOD | Unverified | - |
| 20-21-308-014-0000 | 638 W 69TH ST | Owned by City | - | B3-2 | 6 ENGLEWOOD | Unverified | - |
| 20-21-308-021-0000 | 6824 S LOWE AVE | Owned by City | - | RT-4 | 6 ENGLEWOOD | Unverified | |
| 20-21-300-012-0000 | 6729 S HALSTED ST | Owned by City | - | B1-2 | 6 ENGLEWOOD | Unverified | |
| 20-21-302-015-0000 | 6733 S UNION AVE | Owned by City | - | RT-4 | 6 ENGLEWOOD | Unverified | - |
| 20-22-317-020-0000 | 6944 S PRAIRIE AVE | Owned by City | - | RS-3 | 6 GREATER GRAND CROSSING | Unverified | - |
| 20-22-319-002-0000 | 6905 S CALUMET AVE | Owned by City | - | B3-1 | 6 GREATER GRAND CROSSING | Unverified | - |
| 20-20-411-021-0000 | 1027 W 69TH ST | Owned by City | - | RS-3 | 6 ENGLEWOOD | Unverified | - |
| 20-21-302-032-0000 | 6742 S LOWE AVE | Owned by City | - | RT-4 | 6 ENGLEWOOD | Unverified | - |
| 20-21-302-040-0000 | 6735 S UNION AVE | Owned by City | - | RT-4 | 6 ENGLEWOOD | Unverified | - |
| 20-21-308-003-0000 | 6811 S UNION AVE | Owned by City | - | RT-4 | 6 ENGLEWOOD | Unverified | - |
| 20-20-415-026-0000 | 6808 S HALSTED ST | Owned by City | - | B3-2 | 6 ENGLEWOOD | Unverified | - |
| 20-20-418-038-0000 | 6940 S CARPENTER ST | Owned by City | - | RS-3 | 6 ENGLEWOOD | Unverified | - |
| 20-21-425-002-0000 20-21-425-003-0000 | 7003 S VINCENNES AVE 7005 S VINCENNES AVE | Owned by City Owned by City | - | B3-3 RS-3 | 6 GREATER GRAND CROSSING 6 GREATER GRAND CROSSING | Unverified Unverified | |
| 20-21-425-003-0000 | 7026 S ABERDEEN ST | Owned by City | - | RS-3 | 6 ENGLEWOOD | Unverified | |
| 20-20-429-001-0000 | 7001 S SANGAMON ST | Owned by City | | RT-4 | 6 ENGLEWOOD | Unverified | |
| 20-28-104-011-0000 | 7148 S PARNELL AVE | Owned by City | _ | M1-2 | 6 ENGLEWOOD | Unverified | |
| 20-28-107-026-0000 | 7120 S STEWART AVE | Owned by City | _ | RT-4 | 6 ENGLEWOOD | Unverified | _ |
| 20-21-308-012-0000 | 6845 S UNION AVE | Owned by City | _ | RT-4 | 6 ENGLEWOOD | Partially Verified | _ |
| 20-28-210-021-0000 | 7218 S YALE AVE | Owned by City | - | RT-4 | 6 GREATER GRAND CROSSING | Partially Verified | _ |
| 20-27-203-045-0000 | 7108 S ST LAWRENCE AVE | Owned by City | - | RS-3 | 6 GREATER GRAND CROSSING | Unverified | |
| 20-21-328-033-0000 | 7042 S EGGLESTON AVE | Owned by City | - | RT-4 | 6 ENGLEWOOD | Partially Verified | - |
| 20-28-106-020-0000 | 7114 S EGGLESTON AVE | Owned by City | - | RT-4 | 6 ENGLEWOOD | Unverified | - |
| 20-21-317-007-0000 | 6918 S PARNELL AVE | Owned by City | - | RT-4 | 6 ENGLEWOOD | Unverified | |
| 20-21-326-015-0000 | 7049 S PARNELL AVE | Owned by City | - | RT-4 | 6 ENGLEWOOD | Partially Verified | - |
| 20-20-429-030-0000 | 916 W 71ST ST | Owned by City | - | RT-4 | 6 ENGLEWOOD | Unverified | - |
| 20-22-301-010-0000 | 6737 S WABASH AVE | Owned by City | - | RS-3 | 6 GREATER GRAND CROSSING | Unverified | - |
| 20-29-109-024-0000 | 1223 W 71ST PL | Owned by City | - | RS-2 | 6 WEST ENGLEWOOD | Unverified | |
| 20-28-311-023-0000 | 548 W 76TH ST | Owned by City | - | RS-3 | 6 GREATER GRAND CROSSING | Partially Verified | - |
| 20-20-320-032-0000 | 6928 S ADA ST | Owned by City | - | RS-3 | 6 WEST ENGLEWOOD | Partially Verified | - |
| 20-21-324-001-0000 | 7007 S LOWE AVE | Owned by City | - | RS-3 | 6 ENGLEWOOD | Partially Verified | - |
| 20-21-310-015-0000 20-20-327-018-0000 | 6835 S PARNELL AVE | Owned by City | - | RT-4 | 6 ENGLEWOOD | Partially Verified | |
| 20-20-327-018-0000 | 7000 S LOOMIS BLVD 6714 S GREEN ST | Owned by City Owned by City | - | RS-3 RS-3 | 6 WEST ENGLEWOOD 6 ENGLEWOOD | Partially Verified Unverified | - |
| 20-20-430-002-0000 | 7007 S PEORIA ST | Owned by City | | RT-4 | 6 ENGLEWOOD | Partially Verified | |
| 20-28-211-025-0000 | 7238 S WENTWORTH AVE | Owned by City | _ | C1-2 | 6 GREATER GRAND CROSSING | Unverified | |
| 20-28-108-027-0000 | 7218 S EMERALD AVE | Owned by City | _ | RS-3 | 6 ENGLEWOOD | Unverified | _ |
| 20-29-208-031-0000 | 7224 S MAY ST | Owned by City | - | RS-3 | 6 ENGLEWOOD | Unverified | - |
| 20-21-424-009-0000 | 7004 S VINCENNES AVE | Owned by City | - | RS-3 | 6 GREATER GRAND CROSSING | Partially Verified | - |
| 20-21-414-025-0000 | 6936 S WENTWORTH AVE | Owned by City | - | C1-2 | 6 GREATER GRAND CROSSING | Partially Verified | - |
| 20-28-218-013-0000 | 7347 S PRINCETON AVE | Owned by City | - | RT-4 | 6 GREATER GRAND CROSSING | Unverified | - |
| 20-21-414-030-0000 | 313 W 70TH ST | Owned by City | - | RT-4 | 6 GREATER GRAND CROSSING | Partially Verified | - |
| 20-22-421-025-0000 | 7004 S RHODES AVE | Owned by City | - | RS-3 | 6 GREATER GRAND CROSSING | Partially Verified | - |
| 20-21-315-042-0000 | 701 W 70TH ST | Owned by City | - | RS-3 | 6 ENGLEWOOD | Partially Verified | - |
| 20-21-423-012-0000 | 7008 S PERRY AVE | Owned by City | - | RS-3 | 6 GREATER GRAND CROSSING | Partially Verified | - |
| 20-28-110-028-0000 | 7226 S LOWE AVE | Owned by City | - | RT-4 | 6 ENGLEWOOD | Unverified | - |
| 20-20-418-016-0000 | 6937 S ABERDEEN ST | Owned by City | - | RS-3 | 6 ENGLEWOOD | Unverified | - |
| 20-20-407-044-0000 | 812 W 68TH ST | Owned by City | - | B3-2 | 6 ENGLEWOOD | Unverified | - |
| 20-28-203-026-0000 | 7109 S YALE AVE | Owned by City | - | RT-4 | 6 GREATER GRAND CROSSING | Unverified | - |
| 20-29-202-027-0000 20-28-200-020-0000 | 7110 S CARPENTER ST 7128 S HARVARD AVE | Owned by City Owned by City | - | RS-3 RT-4 | 6 ENGLEWOOD 6 GREATER GRAND CROSSING | Unverified Partially Verified | - |
| 20-28-208-009-0000 | 7237 S STEWART AVE | Owned by City | - | RT-4 | 6 GREATER GRAND CROSSING | Unverified | |
| 20-21-306-012-0000 | 6837 S HALSTED ST | Owned by City | _ | B1-2 | 6 ENGLEWOOD | Unverified | - |
| 20-21-306-029-0000 | 6834 S EMERALD AVE | Owned by City | - | RT-4 | 6 ENGLEWOOD | Unverified | _ |
| 20-28-203-031-0000 | 7152 S WENTWORTH AVE | Owned by City | - | RT-4 | 6 GREATER GRAND CROSSING | Partially Verified | _ |
| 20-28-202-009-0000 | 7125 S PRINCETON AVE | Owned by City | - | RT-4 | 6 GREATER GRAND CROSSING | Partially Verified | _ |
| 20-21-422-024-0000 | 7030 S WENTWORTH AVE | Owned by City | - | RT-4 | 6 GREATER GRAND CROSSING | Partially Verified | - |
| 20-21-416-008-0000 | 6921 S PERRY AVE | Owned by City | - | RS-3 | 6 GREATER GRAND CROSSING | Unverified | - |
| 20-28-122-005-0000 | 7412 S PARNELL AVE | Owned by City | - | RS-3 | 6 ENGLEWOOD | Partially Verified | - |
| 20-28-105-021-0000 | 7152 S NORMAL BLVD | Owned by City | - | RT-4 | 6 ENGLEWOOD | Partially Verified | - |
| 20-28-102-017-0000 | 7151 S UNION AVE | Owned by City | - | RS-3 | 6 ENGLEWOOD | Unverified | - |
| 20-29-114-048-0000 | 7200 S RACINE AVE | Owned by City | - | B1-1 | 6 WEST ENGLEWOOD | Unverified | - |
| 20-28-107-031-0000 | 7136 S STEWART AVE | Owned by City | - | RT-4 | 6 ENGLEWOOD | Unverified | |
| 20-21-307-031-0000 | 6850 S UNION AVE | Owned by City | - | RT-4 | 6 ENGLEWOOD | Partially Verified | - |
| 20-28-218-006-0000 | 7321 S PRINCETON AVE | Owned by City | - | RT-4 | 6 GREATER GRAND CROSSING | Unverified | - |
| 20-28-211-006-0000 | 7229 S YALE AVE | Owned by City | - | RT-4 | 6 GREATER GRAND CROSSING | Partially Verified | - |
| | | | | | | | |

| 20-20-330-026-0000 20-28-106-028-0000 | | | | | | | |
|----------------------------------------------------------------------------------------------------------------------------------------------------------------------------------------------------------------------------------------------------------------------------------------------------------------------------------------------------------------------------------------------------------------------------------------------------------------------------------------------------------------------------------------------------------------------------------------------------------------------------------------------------------------------------------------------------------------------------------------------------------------------------------------------------------------------------------------------------------------------------------------------------------------------------------------------------------------------------------------------------------------------------------------------------------------------|--------------------------------------------------------------------------------------------------------------------------------------------------------------------------------------------------------------------------------------------------------------------------------------------------------------------------------------------------------------------------------------------------------------------------------------------------------------------------------------------------------------------------------------------------------------------------------------------------------------------------------------------------------------------------------------------------------------------------------------------------------------------------------------------------------------------------------------------------------------------------------------------------------------------------------------------------------------------------------------------------------------------------------------------------------------------------------------------------------------------------------------------------------------------------------------------------------------------------------------------------------------------------------------------------------------------------------------------------------------------------------------------------------------------------------------------------------------------------------------------------------------------------------------------------------------------------------------------------------------------------------------------------------------------------------------------------------------------------------------------------------------------------------------------------------------------------------------------------------------------------------------------------------------------------------------------------------------------------------------------------------------------------------------------------------------------------------------------------------------------------------|-------------------------------------------------------------------------------------------------------------------------------------------------------------------------------------------------------------------------------------------------------------------------------------------------------------------------------------------------------------------------------------------------------------------------------------------------------------------------------------------------------------------------------------------------------------------------------------------------------------------------------------------------------------------------------------------------------------------------------------------------------------------------------------------------------------------------------------------------------------------------------------------------------------------------------------------------------------------------------------------------------------------------------------------------|--------------------------------------------------------------------------------------------------------------------------------------------------------------------------------------------------------------------------------------------------------------------------------------------------------------------------------------------------------------------------------------------------------------------------------------------------------------------------------------------------------------------------------------------------------------------------------------------------------------------------------------------------------------------------------------------------------------------------------------------------------------------------------------------------------------------------------------------------------------------------------------------------------------------------------------------------------------------------------------------------------------------------------------------------------------------------------------------------------------------------------------------------------------------------------------------------------------------------------------------------------------------------------------------------------------------------------------------------------------------------------------------------------------------------------------------------------------------------------------------------------------------------------------------------------------------------------------------------------------------------------------------------------------------------------------------------------------------------------------------------------------------------------------------------------------------------------------------------------------|----------------------------------------------------------------------------------------------------------------------------------------------------------------------------------------------------------------------------------------------------------------------------------------------------------------------------------------------------------------------------------------------------------------------------------------------------------------------------------------------------------------------------------------------------------------------------------------------------------------------------------------------------------------------------------------------------------------------------------------------------------------------------------------------------------------------------------------------------------------------------------------------------------------------------------------------------------------------------------------------------------------------------------------------------------------------------------------------------------------------------------------------------------------------------------------------------|-------------------------------------------------------------------------------------------------------------------------------------------------------------------------------------------------------------------------------------------------------------------------------------------------------------------------------------------------------------------------------------------------------------------------------------------------------------------------------------------------------------------------------------------------------------------------------------------------------------------------------------------------------------------------------------------------------------------------------------------------------------------------------------------------------|------------------|---|
| 20-28-106-028-0000 | 7006 S ELIZABETH ST | Owned by City - | RS-3 | 6 WEST ENGLEWOOD | Unverified | - | _ |
| | 7140 S EGGLESTON AVE | Owned by City - | RT-4 | 6 ENGLEWOOD | Unverified | - | - |
| 20-29-212-018-0000 | 7243 S MORGAN ST | Owned by City - | RS-3 | 6 ENGLEWOOD | Unverified | - | - |
| 20-29-229-028-0000 | 7423 S GREEN ST | Owned by City - | B1-2 | 6 ENGLEWOOD | Partially Verified | - | - |
| 20-20-227-020-0000 | 6602 S MORGAN ST | Owned by City - | B1-1 | 6 ENGLEWOOD | Unverified | - | - |
| 20-20-320-002-0000 | 1355 W 69TH ST | Owned by City - | RS-3 | 6 WEST ENGLEWOOD | Unverified | - | - |
| 20-28-208-006-0000 | 7227 S STEWART AVE | Owned by City - | RT-4 | 6 GREATER GRAND CROSSING | Unverified | - | - |
| 20-28-302-032-0000 | 7543 S UNION AVE | Owned by City - | RS-3 | 6 ENGLEWOOD | Partially Verified | - | - |
| 20-20-322-037-0000 | 6946 S ELIZABETH ST | Owned by City - | RS-3 | 6 WEST ENGLEWOOD 6 GREATER GRAND CROSSING | Partially Verified | - | - |
| 20-22-300-026-0000 20-20-327-025-0000 | 6734 S WABASH AVE 7018 S LOOMIS BLVD | Owned by City - Owned by City - | RS-3 RS-3 | 6 WEST ENGLEWOOD | Unverified Unverified | - | - |
| 20-21-317-005-0000 | 6910 S PARNELL AVE | Owned by City - | RT-4 | 6 ENGLEWOOD | Unverified | - | - |
| 20-29-215-041-0000 | 7248 S HALSTED ST | Owned by City - | B1-2 | 6 ENGLEWOOD | Unverified | _ | _ |
| 20-21-424-008-0000 | 7002 S VINCENNES AVE | Owned by City - | RS-3 | 6 GREATER GRAND CROSSING | Partially Verified | _ | _ |
| 20-21-421-015-0000 | 7030 S YALE AVE | Owned by City - | RT-4 | 6 GREATER GRAND CROSSING | Unverified | - | - |
| 20-21-306-010-0000 | 6833 S HALSTED ST | Owned by City - | B1-2 | 6 ENGLEWOOD | Unverified | - | - |
| 20-21-310-044-0000 | 6847 S PARNELL AVE | Owned by City - | RT-4 | 6 ENGLEWOOD | Unverified | - | - |
| 20-21-326-020-0000 | 7008 S NORMAL BLVD | Owned by City - | RT-4 | 6 ENGLEWOOD | Unverified | - | - |
| 20-20-415-029-0000 | 6816 S HALSTED ST | Owned by City - | B3-2 | 6 ENGLEWOOD | Unverified | - | - |
| 20-20-329-009-0000 | 7025 S ADA ST | Owned by City - | RS-3 | 6 WEST ENGLEWOOD | Partially Verified | - | - |
| 20-21-309-016-1001 | 6850 S PARNELL AVE | Owned by City - | RT-4 | 6 ENGLEWOOD | Unverified | - | - |
| 20-20-430-001-0000 | 7005 S PEORIA ST | Owned by City - | RT-4 | 6 ENGLEWOOD | Partially Verified | - | - |
| 20-20-419-019-0000 | 6931 S CARPENTER ST | Owned by City - | RS-3 RT-4 | 6 ENGLEWOOD 6 GREATER GRAND CROSSING | Unverified | - | - |
| 20-28-223-012-0000 20-28-226-016-0000 | 7437 S STEWART AVE 7402 S WENTWORTH AVE | Owned by City - Owned by City - | RS-3 | 6 GREATER GRAND CROSSING | Partially Verified Partially Verified | - | - |
| 20-21-316-031-0000 | 6944 S WALLACE ST | Owned by City - | RS-3 | 6 ENGLEWOOD | Partially Verified | - | - |
| 20-28-220-053-0000 | 7342 S PERRY AVE | Owned by City - | RS-3 | 6 GREATER GRAND CROSSING | Unverified | - | _ |
| 20-20-219-002-0000 | 6509 S CARPENTER ST | Owned by City - | RS-3 | 6 ENGLEWOOD | Unverified | _ | _ |
| 20-20-431-002-0000 | 7005 S GREEN ST | Owned by City - | RT-4 | 6 ENGLEWOOD | Unverified | - | - |
| 20-21-306-037-0000 | 750 W 69TH ST | Owned by City - | B3-2 | 6 ENGLEWOOD | Partially Verified | - | - |
| 20-20-329-015-0000 | 7039 S ADA ST | Owned by City - | RS-3 | 6 WEST ENGLEWOOD | Unverified | - | - |
| 20-29-202-029-0000 | 7116 S CARPENTER ST | Owned by City - | RS-3 | 6 ENGLEWOOD | Unverified | - | - |
| 20-21-326-036-0000 | 7015 S PARNELL AVE | Owned by City - | RT-4 | 6 ENGLEWOOD | Partially Verified | - | - |
| 20-28-100-013-0000 | 7139 S HALSTED ST | Owned by City - | B1-2 | 6 ENGLEWOOD | Unverified | - | - |
| 20-21-325-007-0000 | 7020 S PARNELL AVE | Owned by City - | RT-4 | 6 ENGLEWOOD | Unverified | - | - |
| 20-28-300-023-0000 | 7524 S EMERALD AVE | Owned by City - | RS-3 | 6 ENGLEWOOD | Unverified | - | - |
| 20-29-215-001-0000 | 7201 S GREEN ST | Owned by City - | RS-3 | 6 ENGLEWOOD | Unverified | - | - |
| 20-28-208-016-0000 | 7253 S STEWART AVE | Owned by City - | RT-4 | 6 GREATER GRAND CROSSING | Unverified | - | - |
| 20-20-429-029-0000 | 918 W 71ST ST | Owned by City - | RT-4 | 6 ENGLEWOOD | Unverified | - | - |
| 20-27-230-013-0000 | 7435 S LANGLEY AVE | Owned by City - Owned by City - | RS-3 | 6 GREATER GRAND CROSSING | Partially Verified Unverified | - | - |
| 20-29-215-037-0000 20-28-105-023-0000 | 7234 S HALSTED ST 7130 S NORMAL BLVD | Owned by City - | B1-2 RT-4 | 6 ENGLEWOOD 6 ENGLEWOOD | Unverified | - | - |
| 20-20-414-036-0000 | 6846 S GREEN ST | Owned by City - | RS-3 | 6 ENGLEWOOD | Unverified | | - |
| 20-27-230-033-0000 | 708 E 75TH ST | Owned by City - | B1-1 | 6 GREATER GRAND CROSSING | Partially Verified | - | _ |
| 20-20-415-028-0000 | 6814 S HALSTED ST | Owned by City - | B3-2 | 6 ENGLEWOOD | Unverified | _ | _ |
| 20-21-420-043-0000 | 327 W 70TH PL | Owned by City - | C2-1 | 6 GREATER GRAND CROSSING | Unverified | - | - |
| 20-21-315-004-0000 | 6905 S UNION AVE | Owned by City - | B3-2 | 6 ENGLEWOOD | Partially Verified | - | - |
| 20-27-414-034-0000 | 7646 S EVANS AVE | Owned by City - | RS-3 | 6 GREATER GRAND CROSSING | Unverified | - | - |
| 20-29-104-022-0000 | 1227 W 71ST ST | Owned by City - | RS-3 | 6 WEST ENGLEWOOD | Partially Verified | - | - |
| 20-21-300-018-0000 | 6745 S HALSTED ST | Owned by City - | B1-2 | 6 ENGLEWOOD | Unverified | - | - |
| 20-21-317-019-0000 | 6858 S PARNELL AVE | Owned by City - | RT-4 | 6 ENGLEWOOD | Partially Verified | - | - |
| 20-29-215-043-0000 | 7252 S HALSTED ST | Owned by City - | B1-2 | 6 ENGLEWOOD | Unverified | - | - |
| 20-21-408-035-0000 | 6848 S LAFAYETTE AVE | Owned by City - | RS-3 | 6 GREATER GRAND CROSSING | Partially Verified | - | - |
| 20-20-322-027-0000 | 6922 S ELIZABETH ST | Owned by City - | RS-3 | 6 WEST ENGLEWOOD | Unverified | - | - |
| 20-29-215-038-0000 | 7242 S HALSTED ST | Owned by City - | B1-2 | 6 ENGLEWOOD | Unverified | - | - |
| 20-21-316-001-0000 20-21-420-044-0000 | 615 W 69TH ST 325 W 70TH PL | Owned by City - Owned by City - | B3-2 C2-1 | 6 ENGLEWOOD 6 GREATER GRAND CROSSING | Partially Verified Unverified | - | - |
| 20-20-431-001-0000 | 7003 S GREEN ST | Owned by City - | RT-4 | 6 ENGLEWOOD | Partially Verified | - | - |
| 20-21-306-011-0000 | 6835 S HALSTED ST | Owned by City - | B1-2 | 6 ENGLEWOOD | Unverified | - | _ |
| 20-28-223-016-0000 | 7451 S STEWART AVE | Owned by City - | B3-2 | 6 GREATER GRAND CROSSING | Unverified | _ | _ |
| 20-28-208-001-0000 | 106 W 72ND ST | Owned by City - | RS-3 | 6 GREATER GRAND CROSSING | Partially Verified | - | - |
| 20-28-122-004-0000 | 7408 S PARNELL AVE | Owned by City - | RS-3 | 6 ENGLEWOOD | Unverified | - | - |
| 20-20-323-003-0000 | 1215 W 69TH ST | Owned by City - | RS-3 | 6 WEST ENGLEWOOD | Unverified | - | - |
| 20-20-417-033-0000 | 6928 S ABERDEEN ST | Owned by City - | RS-3 | 6 ENGLEWOOD | Description of the state of | | |
| 20-20-330-035-0000 | 7030 S ELIZABETH ST | | | | Partially Verified | - | - |
| | | Owned by City - | RS-3 | 6 WEST ENGLEWOOD | Unverified | - - | - |
| 20-21-415-019-0000 | 117 W 69TH ST | Owned by City - | C1-2 | 6 WEST ENGLEWOOD 6 GREATER GRAND CROSSING | Unverified Partially Verified | - - - | - |
| 20-21-328-031-0000 | 7036 S STEWART AVE | Owned by City - Owned by City - | C1-2 RT-4 | 6 WEST ENGLEWOOD 6 GREATER GRAND CROSSING 6 ENGLEWOOD | Unverified Partially Verified Unverified | - - - | - |
| 20-21-328-031-0000 20-21-319-010-0000 | 7036 S STEWART AVE 6930 S PARNELL AVE | Owned by City - Owned by City - Owned by City - | C1-2 RT-4 RT-4 | 6 WEST ENGLEWOOD 6 GREATER GRAND CROSSING 6 ENGLEWOOD 6 ENGLEWOOD | Unverified Partially Verified Unverified Unverified | - - - - | |
| 20-21-328-031-0000 20-21-319-010-0000 20-21-422-025-0000 | 7036 S STEWART AVE 6930 S PARNELL AVE 7034 S WENTWORTH AVE | Owned by City - Owned by City - Owned by City - Owned by City - | C1-2 RT-4 RT-4 RT-4 | 6 WEST ENGLEWOOD 6 GREATER GRAND CROSSING 6 ENGLEWOOD 6 ENGLEWOOD 6 GREATER GRAND CROSSING | Unverified Partially Verified Unverified Unverified Partially Verified | - | |
| 20-21-328-031-0000 20-21-319-010-0000 20-21-422-025-0000 20-21-315-005-0000 | 7036 S STEWART AVE 6930 S PARNELL AVE 7034 S WENTWORTH AVE 6909 S UNION AVE | Owned by City - | C1-2 RT-4 RT-4 RT-4 RS-3 | 6 WEST ENGLEWOOD 6 GREATER GRAND CROSSING 6 ENGLEWOOD 6 ENGLEWOOD 6 GREATER GRAND CROSSING 6 ENGLEWOOD | Unverified Partially Verified Unverified Unverified Partially Verified Partially Verified | | |
| 20-21-328-031-0000 20-21-319-010-0000 20-21-422-025-0000 20-21-315-005-0000 20-21-302-020-0000 | 7036 S STEWART AVE 6930 S PARNELL AVE 7034 S WENTWORTH AVE 6909 S UNION AVE 627 W 68TH ST | Owned by City - | C1-2 RT-4 RT-4 RT-4 RS-3 RT-4 | 6 WEST ENGLEWOOD 6 GREATER GRAND CROSSING 6 ENGLEWOOD 6 ENGLEWOOD 6 GREATER GRAND CROSSING 6 ENGLEWOOD 6 ENGLEWOOD 6 ENGLEWOOD | Unverified Partially Verified Unverified Unverified Partially Verified Partially Verified Partially Verified | | - |
| 20-21-328-031-0000 20-21-319-010-0000 20-21-422-025-0000 20-21-315-005-0000 20-21-302-020-0000 20-28-105-009-0000 | 7036 S STEWART AVE 6930 S PARNELL AVE 7034 S WENTWORTH AVE 6909 S UNION AVE 627 W 68TH ST 7106 S NORMAL BLVD | Owned by City - | C1-2 RT-4 RT-4 RT-4 RS-3 RT-4 RT-4 | 6 WEST ENGLEWOOD 6 GREATER GRAND CROSSING 6 ENGLEWOOD 6 ENGLEWOOD 6 GREATER GRAND CROSSING 6 ENGLEWOOD 6 ENGLEWOOD 6 ENGLEWOOD 6 ENGLEWOOD 6 ENGLEWOOD | Unverified Partially Verified Unverified Unverified Partially Verified Partially Verified Partially Verified Partially Verified | | |
| 20-21-328-031-0000 20-21-319-010-0000 20-21-422-025-0000 20-21-315-005-0000 20-21-302-020-0000 | 7036 S STEWART AVE 6930 S PARNELL AVE 7034 S WENTWORTH AVE 6909 S UNION AVE 627 W 68TH ST | Owned by City - | C1-2 RT-4 RT-4 RT-4 RS-3 RT-4 | 6 WEST ENGLEWOOD 6 GREATER GRAND CROSSING 6 ENGLEWOOD 6 ENGLEWOOD 6 GREATER GRAND CROSSING 6 ENGLEWOOD 6 ENGLEWOOD 6 ENGLEWOOD | Unverified Partially Verified Unverified Unverified Partially Verified Partially Verified Partially Verified | | - |
| 20-21-328-031-0000 20-21-319-010-0000 20-21-319-010-0000 20-21-315-005-0000 20-21-302-020-0000 20-21-302-020-0000 20-21-321-004-0000 20-21-321-004-0000 | 7036 S STEWART AVE 6930 S PARNELL AVE 7034 S WENTWORTH AVE 6909 S UNION AVE 627 W 68TH ST 7106 S NORMAL BLVD 7009 S HALSTED ST | Owned by City - | C1-2 RT-4 RT-4 RT-4 RS-3 RT-4 RT-4 B1-2 | 6 WEST ENGLEWOOD 6 GREATER GRAND CROSSING 6 ENGLEWOOD 6 ENGLEWOOD 6 GREATER GRAND CROSSING 6 ENGLEWOOD 6 ENGLEWOOD 6 ENGLEWOOD 6 ENGLEWOOD 6 ENGLEWOOD 6 ENGLEWOOD | Unverified Partially Verified Unverified Unverified Partially Verified Partially Verified Partially Verified Partially Verified Unverified Unverified | | |
| 20-21-328-031-0000 20-21-319-010-0000 20-21-319-010-0000 20-21-315-005-0000 20-21-302-020-0000 20-28-105-009-0000 20-21-312-004-0000 20-29-211-018-0000 | 7036 S STEWART AVE 6930 S PARNELL AVE 7034 S WENTWORTH AVE 6909 S UNION AVE 627 W 68TH ST 7106 S NORMAL BLVD 7009 S HALSTED ST 7249 S CARPENTER ST | Owned by City - | C1-2 RT-4 RT-4 RT-4 RS-3 RT-4 RT-4 B1-2 RS-3 | 6 WEST ENGLEWOOD 6 GREATER GRAND CROSSING 6 ENGLEWOOD 6 ENGLEWOOD 6 GREATER GRAND CROSSING 6 ENGLEWOOD | Unverified Partially Verified Unverified Unverified Partially Verified Partially Verified Partially Verified Partially Verified Unverified Unverified Unverified | | |
| 20-21-328-031-0000 20-21-319-010-0000 20-21-319-0000 20-21-315-005-0000 20-21-302-020-0000 20-21-302-020-0000 20-21-321-004-0000 20-29-211-018-0000 20-20-227-022-0000 | 7036 S STEWART AVE 6903 S PARNELL AVE 7034 S WENTWORTH AVE 6909 S UNION AVE 627 W 68TH ST 7106 S NORMAL BLVD 7009 S HALSTED ST 7249 S CARPENTER ST 7018 S MORGAN ST | Owned by City | C1-2 RT-4 RT-4 RT-4 RS-3 RT-4 RT-4 B1-2 RS-3 RT-4 | 6 WEST ENGLEWOOD 6 GREATER GRAND CROSSING 6 ENGLEWOOD 6 ENGLEWOOD 6 GREATER GRAND CROSSING 6 ENGLEWOOD | Unverified Partially Verified Unverified Unverified Partially Verified Partially Verified Partially Verified Partially Verified Unverified Unverified Unverified Unverified Unverified | | |
| 20-21-328-031-0000 20-21-319-010-0000 20-21-319-0000 20-21-315-005-0000 20-21-315-005-0000 20-21-302-020-0000 20-21-321-004-0000 20-29-211-018-0000 20-29-211-018-0000 20-29-211-018-0000 20-28-123-019-0000 20-28-123-019-0000 20-28-208-018-0000 20-28-208-018-0000 | 7036 S STEWART AVE 6909 S PARNELL AVE 7034 S WENTWORTH AVE 6909 S UNION AVE 627 W 68TH ST 7106 S NORMAL BLVD 7009 S HALSTED ST 7249 S CARPENTER ST 7018 S MORGAN ST 7412 S NORMAL AVE 7248 S MAY ST 117 W 73RD ST | Owned by City | C1-2 RT-4 RT-4 RT-4 RS-3 RT-4 RT-4 B1-2 RS-3 RT-4 RS-3 RS-3 RS-3 | 6 WEST ENGLEWOOD 6 GREATER GRAND CROSSING 6 ENGLEWOOD 6 ENGLEWOOD 6 GREATER GRAND CROSSING 6 ENGLEWOOD 6 GREATER GRAND CROSSING | Unverified Partially Verified Unverified Unverified Unverified Partially Verified Partially Verified Partially Verified Unverified Unverified Unverified Unverified Unverified Unverified Unverified Partially Verified Partially Verified Partially Verified Partially Verified | | |
| 20-21-328-031-0000 20-21-319-010-0000 20-21-319-010-0000 20-21-315-005-0000 20-21-302-020-0000 20-21-302-009-0000 20-21-321-004-0000 20-29-211-018-0000 20-29-211-018-0000 20-29-208-018-0000 20-29-208-041-0000 20-28-208-018-0000 20-21-421-003-0000 | 7036 S STEWART AVE 6930 S PARNELL AVE 6930 S PARNELL AVE 6909 S UNION AVE 627 W 68TH ST 7106 S NORMAL BLVD 7009 S HALSTED ST 7249 S CARPENTER ST 7018 S MORGAN ST 7412 S NORMAL AVE 7248 S MAY ST 117 W 73RD ST 7027 S PRINCETON AVE | Owned by City | C1-2 RT-4 RT-4 RS-3 RT-4 RT-4 B1-2 RS-3 RT-4 RS-3 RS-3 RS-3 RS-3 | 6 WEST ENGLEWOOD 6 GREATER GRAND CROSSING 6 ENGLEWOOD 6 ENGLEWOOD 6 GREATER GRAND CROSSING 6 ENGLEWOOD 6 GREATER GRAND CROSSING 6 GREATER GRAND CROSSING | Unverified Partially Verified Unverified Unverified Partially Verified Partially Verified Partially Verified Partially Verified Unverified Unverified Unverified Unverified Partially Verified Unverified Partially Verified Unverified Partially Verified Partially Verified Partially Verified | | |
| 20-21-328-031-0000 20-21-319-010-0000 20-21-319-010-0000 20-21-315-005-0000 20-21-302-020-0000 20-28-105-009-0000 20-29-211-018-0000 20-29-211-018-0000 20-29-212-019-0000 20-28-123-019-0000 20-28-123-019-0000 20-28-208-018-0000 20-28-208-018-0000 20-28-217-007-0000 | 7036 S STEWART AVE 6930 S PARNELL AVE 7034 S WENTWORTH AVE 6909 S UNION AVE 627 W 68TH ST 7106 S NORMAL BLVD 7009 S HALSTED ST 7249 S CARPENTER ST 7018 S MORGAN ST 7412 S NORMAL AVE 7248 S MAY ST 117 W 73RD ST 7027 S PRINCETON AVE 7331 S HARVARD AVE | Owned by City | C1-2 RT-4 RT-4 RS-3 RT-4 B1-2 RS-3 RT-4 RS-3 RS-3 RS-3 RS-3 RS-3 RT-4 | 6 WEST ENGLEWOOD 6 GREATER GRAND CROSSING 6 ENGLEWOOD 6 ENGLEWOOD 6 GREATER GRAND CROSSING 6 ENGLEWOOD 6 GREATER GRAND CROSSING 6 GREATER GRAND CROSSING 6 GREATER GRAND CROSSING | Unverified Partially Verified Unverified Unverified Partially Verified Partially Verified Partially Verified Partially Verified Unverified Unverified Unverified Unverified Unverified Unverified Unverified Partially Verified Unverified Partially Verified Partially Verified Unverified Unverified Unverified Unverified | | |
| 20-21-328-031-0000 20-21-319-010-0000 20-21-319-0000 20-21-315-005-0000 20-21-315-005-0000 20-21-302-020-0000 20-21-321-004-0000 20-29-211-018-0000 20-29-211-018-0000 20-29-210-018-0000 20-28-123-019-0000 20-28-208-048-0000 20-21-421-003-0000 20-28-217-007-0000 20-28-219-079-0000 | 7036 S STEWART AVE 6909 S PARNELL AVE 7034 S WENTWORTH AVE 6909 S UNION AVE 627 W 68TH ST 7106 S NORMAL BLVD 7009 S HALSTED ST 7249 S CARPENTER ST 7018 S MORGAN ST 7412 S NORMAL AVE 7248 S MAY ST 117 W 73RD ST 7027 S PRINCETON AVE 6916 S LOOMIS BLVD | Owned by City | C1-2 RT-4 RT-4 RS-3 RT-4 B1-2 RS-3 RT-4 RS-3 RS-3 RS-3 RS-3 RT-4 RS-3 | 6 WEST ENGLEWOOD 6 GREATER GRAND CROSSING 6 ENGLEWOOD 6 GREATER GRAND CROSSING | Unverified Partially Verified Unverified Unverified Partially Verified Partially Verified Partially Verified Partially Verified Unverified Unverified Unverified Unverified Partially Verified Partially Verified Partially Verified Unverified Unverified Unverified Unverified Unverified | | |
| 20-21-328-031-0000 20-21-319-0110-0000 20-21-319-010-0000 20-21-315-005-0000 20-21-302-020-0000 20-21-302-020-0000 20-22-321-004-0000 20-29-211-018-0000 20-29-211-018-0000 20-29-208-041-0000 20-29-208-041-0000 20-28-208-018-0000 20-28-217-007-0000 20-28-217-007-0000 20-28-225-019-0000 | 7036 S STEWART AVE 6930 S PARNELL AVE 7034 S WENTWORTH AVE 6909 S UNION AVE 627 W 68TH ST 7106 S NORMAL BLVD 7009 S HALSTED ST 7249 S CARPENTER ST 7018 S MORGAN ST 7412 S NORMAL AVE 7248 S MAY ST 117 W 73RD ST 7027 S PRINCETON AVE 7331 S HARVARD AVE 6916 S LOOMIS BLVD 7420 S VINCENNES AVE | Owned by City | C1-2 RT-4 RT-4 RT-4 RS-3 RT-4 B1-2 RS-3 RT-4 RS-3 RS-3 RS-3 RS-3 RS-3 RT-4 RT-4 | 6 WEST ENGLEWOOD 6 GREATER GRAND CROSSING 6 ENGLEWOOD 6 ENGLEWOOD 6 GREATER GRAND CROSSING 6 ENGLEWOOD 6 GREATER GRAND CROSSING 6 GREATER GRAND CROSSING 6 WEST ENGLEWOOD 6 WEST ENGLEWOOD | Unverified Partially Verified Unverified Unverified Partially Verified Partially Verified Partially Verified Partially Verified Unverified Unverified Unverified Unverified Partially Verified Unverified Unverified Unverified Unverified Unverified Unverified Partially Verified Unverified Partially Verified Unverified Unverified Unverified Partially Verified Partially Verified | | |
| 20-21-328-031-0000 20-21-319-010-0000 20-21-319-010-0000 20-21-315-005-0000 20-21-302-020-0000 20-21-302-000-0000 20-21-310-00-0000 20-29-211-018-0000 20-29-211-018-0000 20-29-208-018-0000 20-28-123-019-0000 20-28-213-019-0000 20-28-213-019-0000 20-28-211-007-0000 20-208-018-0000 20-28-217-007-0000 20-28-217-007-0000 20-28-215-019-0000 20-28-215-00000 20-28-215-00000 20-28-215-00000 20-28-215-00000 | 7036 S STEWART AVE 6903 S PARNELL AVE 7034 S WENTWORTH AVE 6909 S UNION AVE 6909 S UNION AVE 6709 S UNION AVE 7009 S HALSTED ST 7249 S CARPENTER ST 7018 S MORGAN ST 7412 S NORMAL AVE 7248 S MAY ST 117 W 73RD ST 7027 S PRINCETON AVE 7331 S HARVARD AVE 6916 S LOOMIS BLVD 7420 S VINCENNES AVE 6913 S RACINE AVE | Owned by City | C1-2 RT-4 RT-4 RT-4 RS-3 RT-4 RT-2 RS-3 RT-4 RS-3 RS-3 RS-3 RT-4 RS-3 C1-2 C1-1 | 6 WEST ENGLEWOOD 6 GREATER GRAND CROSSING 6 ENGLEWOOD 6 ENGLEWOOD 6 GREATER GRAND CROSSING 6 ENGLEWOOD 6 GREATER GRAND CROSSING 6 GREATER GRAND CROSSING 6 GREATER GRAND CROSSING 6 WEST ENGLEWOOD 6 GREATER GRAND CROSSING 6 GREATER GRAND CROSSING 6 WEST ENGLEWOOD 6 GREATER GRAND CROSSING 6 GREATER GRAND CROSSING | Unverified Partially Verified Unverified Unverified Partially Verified Partially Verified Partially Verified Partially Verified Unverified Partially Verified Unverified Partially Verified Unverified Unverified Unverified Unverified Unverified Unverified | | |
| 20-21-328-031-0000 20-21-319-0110-0000 20-21-319-010-0000 20-21-315-005-0000 20-21-302-020-0000 20-21-302-020-0000 20-22-321-004-0000 20-29-211-018-0000 20-29-211-018-0000 20-29-208-041-0000 20-29-208-041-0000 20-28-208-018-0000 20-28-217-007-0000 20-28-217-007-0000 20-28-225-019-0000 | 7036 S STEWART AVE 6909 S PARNELL AVE 7034 S WENTWORTH AVE 6909 S UNION AVE 627 W 68TH ST 7106 S NORMAL BLVD 7009 S HALSTED ST 7249 S CARPENTER ST 7018 S MORGAN ST 7412 S NORMAL AVE 7248 S MAY ST 117 W 73RD ST 7027 S PRINCETON AVE 7331 S HARVARD AVE 6916 S LOOMIS BLVD 7420 S VINCENNES AVE 6913 S RACINE AVE 7322 S HALSTED ST | Owned by City | C1-2 RT-4 RT-4 RT-4 R5-3 RT-4 R5-3 RT-4 R5-3 R5-3 RT-4 R5-3 C1-2 C1-1 B1-2 | 6 WEST ENGLEWOOD 6 GREATER GRAND CROSSING 6 ENGLEWOOD 6 ENGLEWOOD 6 ERGATER GRAND CROSSING 6 ENGLEWOOD 6 GREATER GRAND CROSSING 6 GREATER GRAND CROSSING 6 GREATER GRAND CROSSING 6 WEST ENGLEWOOD 6 ENGLET GRAND CROSSING 6 WEST ENGLEWOOD 6 GREATER GRAND CROSSING 6 WEST ENGLEWOOD 6 GREATER GRAND CROSSING 6 ENGLEWOOD 6 ENGLEWOOD 6 ENGLEWOOD | Unverified Verified Unverified Unverified Unverified Unverified Partially Verified Partially Verified Partially Verified Unverified Unverified Unverified Unverified Unverified Unverified Unverified Unverified Partially Verified Partially Verified Unverified | | |
| 20-21-328-031-0000 20-21-319-010-0000 20-21-319-0000 20-21-315-005-0000 20-21-315-005-0000 20-21-302-020-0000 20-21-321-004-0000 20-29-211-018-0000 20-29-211-018-0000 20-29-210-018-0000 20-28-123-019-0000 20-28-208-018-0000 20-21-421-003-0000 20-28-217-007-0000 20-28-217-007-0000 20-28-215-019-0000 20-28-215-019-0000 20-28-215-019-0000 20-29-215-038-0000 20-29-215-038-0000 | 7036 S STEWART AVE 6903 S PARNELL AVE 7034 S WENTWORTH AVE 6909 S UNION AVE 6909 S UNION AVE 6709 S UNION AVE 7009 S HALSTED ST 7249 S CARPENTER ST 7018 S MORGAN ST 7412 S NORMAL AVE 7248 S MAY ST 117 W 73RD ST 7027 S PRINCETON AVE 7331 S HARVARD AVE 6916 S LOOMIS BLVD 7420 S VINCENNES AVE 6913 S RACINE AVE | Owned by City | C1-2 RT-4 RT-4 RT-4 RS-3 RT-4 RT-2 RS-3 RT-4 RS-3 RS-3 RS-3 RT-4 RS-3 C1-2 C1-1 | 6 WEST ENGLEWOOD 6 GREATER GRAND CROSSING 6 ENGLEWOOD 6 ENGLEWOOD 6 GREATER GRAND CROSSING 6 ENGLEWOOD 6 GREATER GRAND CROSSING 6 GREATER GRAND CROSSING 6 GREATER GRAND CROSSING 6 WEST ENGLEWOOD 6 GREATER GRAND CROSSING 6 GREATER GRAND CROSSING 6 WEST ENGLEWOOD 6 GREATER GRAND CROSSING 6 GREATER GRAND CROSSING | Unverified Partially Verified Unverified Unverified Partially Verified Partially Verified Partially Verified Partially Verified Unverified Partially Verified Unverified Partially Verified Unverified Unverified Unverified Unverified Unverified Unverified | | |
| 20-21-328-031-0000 20-21-319-0110-0000 20-21-319-010-0000 20-21-315-005-0000 20-21-302-020-0000 20-21-302-020-0000 20-21-321-004-0000 20-29-211-018-0000 20-29-211-018-0000 20-29-208-041-0000 20-29-208-041-0000 20-28-208-018-0000 20-28-217-007-0000 20-28-217-007-0000 20-28-215-036-0000 20-29-215-036-0000 20-29-215-036-0000 20-28-211-003-0000 | 7036 S STEWART AVE 6930 S PARNELL AVE 7034 S WENTWORTH AVE 6909 S UNION AVE 627 W 68TH ST 7106 S NORMAL BLVD 7009 S HALSTED ST 7249 S CARPENTER ST 7018 S MORGAN ST 7412 S NORMAL AVE 7248 S MAY ST 117 W 73RD ST 7027 S PRINCETON AVE 7331 S HARVARD AVE 6916 S LOOMIS BLVD 7420 S VINCENNES AVE 6913 S RACINE AVE 6913 S RACINE AVE 6913 S RACINE AVE 6913 S HALSTED ST 7217 S YALE AVE | Owned by City | C1-2 RT-4 RT-4 RT-4 R5-3 RT-4 B1-2 R5-3 RT-4 R5-3 R5-3 RT-4 RF-3 C1-2 C1-1 C1-2 RT-4 | 6 WEST ENGLEWOOD 6 GREATER GRAND CROSSING 6 ENGLEWOOD 6 ENGLEWOOD 6 GREATER GRAND CROSSING 6 ENGLEWOOD 6 GREATER GRAND CROSSING 6 GREATER GRAND CROSSING 6 GREATER GRAND CROSSING 6 WEST ENGLEWOOD 6 GREATER GRAND CROSSING 6 ENGLEWOOD 6 ENGLEWOOD 6 ENGLEWOOD 6 GREATER GRAND CROSSING | Unverified Partially Verified Unverified Unverified Partially Verified Partially Verified Partially Verified Partially Verified Unverified | | |
| 20-21-328-031-0000 20-21-319-010-0000 20-21-319-010-0000 20-21-315-005-0000 20-21-315-005-0000 20-21-315-005-0000 20-21-321-004-0000 20-22-31-108-0000 20-29-210-108-0000 20-28-123-019-0000 20-28-123-019-0000 20-28-208-018-0000 20-21-421-003-0000 20-28-219-0000 20-28-219-0000 20-28-219-0000 20-28-219-0000 20-28-215-036-0000 20-29-215-036-0000 20-28-211-003-0000 20-28-211-003-0000 | 7036 S STEWART AVE 6930 S PARNELL AVE 7034 S WENTWORTH AVE 6909 S UNION AVE 627 W 68TH ST 7106 S NORMAL BLVD 7009 S HALSTED ST 7249 S CARPENTER ST 7018 S MORGAN ST 7412 S NORMAL AVE 7248 S MAY ST 117 W 73RD ST 7027 S PRINCETON AVE 7331 S HARVARD AVE 6916 S LOOMIS BLVD 7420 S VINCENNES AVE 6913 S RACINE AVE 6913 S RACINE AVE 6933 S ELIZABETH ST 7441 S STEWART AVE 6824 S PEORIA ST | Owned by City | C1-2 RT-4 RT-4 RT-4 RT-4 RT-4 RT-4 B1-2 RS-3 RS-3 RS-3 RS-3 RS-3 RS-3 RT-4 RT-4 RS-3 RS-3 RS-3 RT-4 RT-4 RT-4 RT-4 RT-4 RT-4 RT-4 RT-4 | 6 WEST ENGLEWOOD 6 GREATER GRAND CROSSING 6 ENGLEWOOD 6 ENGLEWOOD 6 GREATER GRAND CROSSING 6 ENGLEWOOD 6 GREATER GRAND CROSSING 6 GREATER GRAND CROSSING 6 GREATER GRAND CROSSING 6 WEST ENGLEWOOD 6 ENGLEWOOD 6 GREATER GRAND CROSSING 6 GREATER GRAND CROSSING 6 WEST ENGLEWOOD 6 GREATER GRAND CROSSING 6 ENGLEWOOD 6 GREATER GRAND CROSSING 6 WEST ENGLEWOOD | Unverified Partially Verified Unverified Unverified Partially Verified Partially Verified Partially Verified Partially Verified Unverified | | |
| 20-21-328-031-0000 20-21-319-010-0000 20-21-319-010-0000 20-21-315-005-0000 20-21-315-005-0000 20-21-312-005-0000 20-21-321-004-0000 20-21-321-004-0000 20-22-11-31-004-0000 20-28-123-019-0000 20-28-123-019-0000 20-28-123-019-0000 20-21-421-003-0000 20-28-123-019-0000 20-28-215-019-0000 20-28-215-019-0000 20-28-215-036-0000 20-28-215-036-0000 20-28-215-036-0000 20-28-233-010-0000 20-28-233-010-0000 20-28-233-010-0000 20-28-233-010-0000 20-28-233-010-0000 20-28-233-010-0000 20-28-233-010-0000 20-28-233-010-0000 20-28-233-010-0000 20-20-213-033-0000 20-20-213-033-0000 20-20-213-033-0000 20-20-213-033-0000 20-20-213-033-0000 20-20-213-033-0000 20-20-213-033-0000 | 7036 S STEWART AVE 6909 S PARNELL AVE 7034 S WENTWORTH AVE 6909 S UNION AVE 627 W 68TH ST 7106 S NORMAL BLVD 7009 S HALSTED ST 7249 S CARPENTER ST 7018 S MORGAN ST 7412 S NORMAL AVE 7248 S MAY ST 117 W 73RD ST 7027 S PRINCETON AVE 7331 S HARVARD AVE 6916 S LOOMIS BLVD 7420 S VINCENNES AVE 6913 S RACINE AVE 7322 S HALSTED ST 7217 S YALE AVE 6933 S ELIZABETH ST 7441 S STEWART AVE 6824 S PEORIA ST 6824 S PEORIA ST 6824 S PEORIA ST | Owned by City | C1-2 RT-4 RT-4 RT-4 RT-4 RT-4 RT-4 RT-4 RS-3 RT-4 RS-3 RS-3 RT-4 RS-3 C1-2 C1-1 B1-2 RT-4 RS-3 RT-4 RS-3 RT-4 RT-4 RS-3 RT-4 RT-4 RT-4 RT-4 RT-4 RT-4 RT-4 RT-4 | 6 WEST ENGLEWOOD 6 GREATER GRAND CROSSING 6 ENGLEWOOD 6 ENGLEWOOD 6 GREATER GRAND CROSSING 6 ENGLEWOOD 6 GREATER GRAND CROSSING 6 ENGLEWOOD 6 GREATER GRAND CROSSING 6 ENGLEWOOD 6 GREATER GRAND CROSSING 6 ENGLEWOOD 6 GREATER GRAND CROSSING | Unverified Partially Verified Unverified Unverified Unverified Partially Verified Partially Verified Partially Verified Unverified Partially Verified Unverified Partially Verified | | |
| 20-21-328-031-0000 20-21-319-010-0000 20-21-319-010-0000 20-21-315-005-0000 20-21-315-005-0000 20-21-302-020-0000 20-21-321-004-0000 20-29-211-018-0000 20-29-211-018-0000 20-28-128-019-0000 20-28-128-019-0000 20-28-208-041-0000 20-28-211-003-0000 20-28-217-007-0000 20-28-215-036-0000 20-28-215-036-0000 20-28-211-003-0000 20-28-211-003-0000 20-28-211-003-0000 20-28-211-003-0000 20-28-211-003-0000 20-28-211-003-0000 20-28-211-003-0000 20-28-23-010-0000 20-28-23-010-0000 20-28-23-010-0000 20-28-23-010-0000 20-28-23-010-0000 20-28-23-010-0000 20-28-23-010-0000 20-28-23-010-0000 20-28-23-010-0000 20-28-23-010-0000 20-28-23-010-0000 20-28-23-010-0000 20-28-23-010-0000 20-28-23-010-0000 20-28-23-010-0000 20-28-23-010-0000 20-28-209-024-0000 | 7036 S STEWART AVE 6903 S PARNELL AVE 7034 S WENTWORTH AVE 6909 S UNION AVE 627 W 68TH ST 7106 S NORMAL BLVD 7009 S HALSTED ST 7249 S CARPENTER ST 7018 S MORGAN ST 7412 S NORMAL AVE 7248 S MAY ST 117 W 73RD ST 7027 S PRINCETON AVE 7331 S HARVARD AVE 6916 S LOOMIS BLVD 7420 S VINCENNES AVE 6913 S RACINE AVE 7232 S HALSTED ST 7217 S YALE AVE 6933 S ELIZABETH ST 7441 S STEWART AVE 6824 S PEORIA ST 6829 S HARVARD AVE 7246 S PRINCETON AVE | Owned by City | C1-2 RT-4 RT-4 RT-4 R5-3 RT-4 R5-3 RT-4 R5-3 RT-4 R5-3 RT-4 R5-3 C1-2 C1-1 B1-2 RT-4 R5-3 RT-4 R5-3 RT-4 R5-3 RT-4 R5-3 RT-4 R5-3 RT-4 RT-4 R5-3 RT-4 RT-4 RT-4 RT-4 RT-4 RT-4 RT-4 RT-4 | 6 WEST ENGLEWOOD 6 GREATER GRAND CROSSING 6 ENGLEWOOD 6 ENGLEWOOD 6 GREATER GRAND CROSSING 6 ENGLEWOOD 6 GREATER GRAND CROSSING 6 GREATER GRAND CROSSING 6 GREATER GRAND CROSSING 6 GREATER GRAND CROSSING 6 ENGLEWOOD 6 GREATER GRAND CROSSING 6 WEST ENGLEWOOD 6 GREATER GRAND CROSSING 6 WEST ENGLEWOOD 6 GREATER GRAND CROSSING 6 GREATER GRAND CROSSING 6 GREATER GRAND CROSSING | Unverified Verified Unverified Unverified Unverified Unverified Partially Verified Partially Verified Partially Verified Unverified Unverified Unverified Unverified Unverified Unverified Verified Verified Verified Verified Unverified Partially Verified Unverified Unverified Unverified Unverified Unverified Unverified Unverified | | |
| 20-21-328-031-0000 20-21-319-0110-0000 20-21-319-010-0000 20-21-315-005-0000 20-21-302-020-0000 20-21-302-020-0000 20-21-302-0000 20-22-11-018-0000 20-29-211-018-0000 20-29-211-018-0000 20-29-208-041-0000 20-28-218-018-0000 20-28-218-0019-0000 20-28-217-007-0000 20-28-217-007-0000 20-28-217-007-0000 20-28-217-007-0000 20-28-217-007-0000 20-28-217-007-0000 20-28-217-007-0000 20-28-217-007-0000 20-28-217-007-0000 20-28-217-007-0000 20-29-215-036-0000 20-28-210-0000 20-28-211-003-0000 20-28-211-003-0000 20-28-210-0000 20-28-210-0000 20-28-29-00000 20-28-29-00000 20-28-29-00000 20-28-29-000000 20-28-29-000000 20-28-209-024-00000 20-28-210-000000000000000000000000000000 | 7036 S STEWART AVE 6930 S PARNELL AVE 7034 S WENTWORTH AVE 6909 S UNION AVE 627 W 68TH ST 7106 S NORMAL BLVD 7009 S HALSTED ST 7249 S CARPENTER ST 7018 S MORGAN ST 7412 S NORMAL AVE 7248 S MAY ST 117 W 73RD ST 7027 S PRINCETON AVE 7331 S HARVARD AVE 6916 S LOOMIS BLVD 7420 S VINCENNES AVE 6913 S RACINE AVE 6933 S RACINE AVE 6933 S ELIZABETH ST 7411 S TWALE AVE 6933 S ELIZABETH ST 7441 S STEWART AVE 6824 S PEORIA ST 6929 S HARVARD AVE 7426 S PRINCETON AVE 7332 S HALSTED ST 7217 S YALE AVE | Owned by City | C1-2 RT-4 RT-4 RT-4 RT-4 RT-4 B1-2 RS-3 RS-3 RS-3 RS-3 RS-3 RT-4 RS-3 RT-4 RT-4 RS-3 RT-4 RT-4 RS-3 RT-4 RT-4 RS-3 RT-4 RT-4 RT-4 RT-4 RT-4 RT-4 RT-4 RT-4 | 6 WEST ENGLEWOOD 6 GREATER GRAND CROSSING 6 ENGLEWOOD 6 ENGLEWOOD 6 GREATER GRAND CROSSING 6 ENGLEWOOD 6 GREATER GRAND CROSSING 6 GREATER GRAND CROSSING 6 GREATER GRAND CROSSING 6 WEST ENGLEWOOD 6 ENGLEWOOD 6 GREATER GRAND CROSSING 6 GREATER GRAND CROSSING 6 WEST ENGLEWOOD 6 GREATER GRAND CROSSING 6 ENGLEWOOD 6 GREATER GRAND CROSSING 6 WEST ENGLEWOOD 6 GREATER GRAND CROSSING 6 MELEWOOD 6 GREATER GRAND CROSSING 6 ENGLEWOOD 6 GREATER GRAND CROSSING | Unverified Verified | | |
| 20-21-328-031-0000 20-21-319-010-0000 20-21-319-010-0000 20-21-315-005-0000 20-21-315-005-0000 20-21-315-005-0000 20-21-321-004-0000 20-21-321-004-0000 20-29-210-1108-0000 20-28-123-019-0000 20-28-123-019-0000 20-28-123-019-0000 20-28-123-019-0000 20-28-123-019-0000 20-28-208-018-0000 20-28-215-007-0000 20-28-215-0000 20-28-215-0000 20-28-215-0000 20-28-215-0000 20-28-215-0000 20-28-215-0000 20-28-23-010-0000 20-28-23-010-0000 20-28-23-010-0000 20-28-29-0000 20-28-29-0000 20-28-29-0000 20-28-29-0000 20-28-29-0000 20-28-29-0000 20-28-29-0000 20-28-29-0000 20-28-29-00000 20-28-29-0000 20-28-29-0000 20-28-15-025-0000 | 7036 S STEWART AVE 6909 S PARNELL AVE 7034 S WENTWORTH AVE 6909 S UNION AVE 627 W 68TH ST 7106 S NORMAL BLVD 7009 S HALSTED ST 7249 S CARPENTER ST 7118 S MORGAN ST 7412 S NORMAL AVE 7248 S MAY ST 117 W 73RD ST 7027 S PRINCETON AVE 7331 S HARVARD AVE 6916 S LOOMIS BLVD 7420 S VINCENNES AVE 6913 S RACINE AVE 7232 S HALSTED ST 7217 S VALE AVE 6933 S ELIZABETH ST 7441 S STEWART AVE 6824 S PEORIA ST 6824 S PEORIA ST 6929 S HARVARD AVE 7246 S PRINCETON AVE 7236 S PRINCETON AVE 7217 S VALE AVE 6933 S ELIZABETH ST 7441 S STEWART AVE 6824 S PEORIA ST 6929 S HARVARD AVE 7246 S PRINCETON AVE 7133 S NORMAL BLVD 637 W 69TH ST | Owned by City | C1-2 RT-4 RT-4 RT-4 RT-4 RT-4 RT-4 RT-4 RS-3 RT-4 RS-3 RS-3 RT-4 RS-3 C1-2 RT-4 RS-3 RT-4 RT-4 RT-4 RT-4 RT-4 RT-4 RT-4 RT-4 | 6 WEST ENGLEWOOD 6 GREATER GRAND CROSSING 6 ENGLEWOOD 6 ENGLEWOOD 6 GREATER GRAND CROSSING 6 ENGLEWOOD 6 GREATER GRAND CROSSING 6 WEST ENGLEWOOD 6 GREATER GRAND CROSSING 6 WEST ENGLEWOOD 6 GREATER GRAND CROSSING 6 ENGLEWOOD 6 ENGLEWOOD | Unverified Partially Verified Unverified Unverified Partially Verified Partially Verified Partially Verified Partially Verified Unverified Partially Verified Unverified Partially Verified Unverified Partially Verified Unverified Partially Verified Unverified | | |
| 20-21-328-031-0000 20-21-319-010-0000 20-21-319-010-0000 20-21-315-005-0000 20-21-315-005-0000 20-21-302-020-0000 20-21-302-020-0000 20-21-321-004-0000 20-29-211-018-0000 20-29-211-018-0000 20-29-208-041-0000 20-28-208-018-0000 20-21-421-003-0000 20-28-217-007-0000 20-28-215-019-0000 20-28-215-019-0000 20-28-215-036-0000 20-28-211-003-0000 20-29-215-036-0000 20-28-211-003-0000 20-28-211-003-0000 20-28-211-003-0000 20-28-211-003-0000 20-28-211-003-0000 20-28-211-003-0000 20-28-211-003-0000 20-28-211-003-0000 20-28-211-003-0000 20-28-211-003-0000 20-28-211-003-0000 20-28-211-003-0000 20-28-211-003-0000 20-28-211-003-0000 20-28-21-003-0000 20-28-21-03-003-0000 20-28-21-03-003-0000 20-28-21-03-003-0000 20-27-03-003-0000 | 7036 S STEWART AVE 6903 S PARNELL AVE 7034 S WENTWORTH AVE 6909 S UNION AVE 627 W 68TH ST 7106 S NORMAL BLVD 7009 S HALSTED ST 7249 S CARPENTER ST 7018 S MORGAN ST 7412 S NORMAL AVE 7248 S MAY ST 117 W 73RD ST 7027 S PRINCETON AVE 7331 S HARVARD AVE 6916 S LOOMIS BLVD 7420 S VINCENNES AVE 6913 S RACINE AVE 7232 S HALSTED ST 7217 S YALE AVE 6933 S ELIZABETH ST 7441 S STEWART AVE 6824 S PEORIA ST 6829 S HARVARD AVE 7246 S PRINCETON AVE 7351 S NORMAL BLVD 6746 S PEORIA ST 6746 S PRINCETON AVE 7313 S NORMAL BLVD 6737 W 69TH ST | Owned by City | C1-2 RT-4 RT-4 RT-4 RT-4 RT-4 RT-4 RT-4 RT-4 | 6 WEST ENGLEWOOD 6 GREATER GRAND CROSSING 6 ENGLEWOOD 6 ENGLEWOOD 6 ERGATER GRAND CROSSING 6 ENGLEWOOD 6 ERGATER GRAND CROSSING 6 GREATER GRAND CROSSING 6 GREATER GRAND CROSSING 6 GREATER GRAND CROSSING 6 ENGLEWOOD 6 GREATER GRAND CROSSING 6 WEST ENGLEWOOD 6 GREATER GRAND CROSSING 6 ENGLEWOOD 6 GREATER GRAND CROSSING | Unverified Partially Verified Unverified Unverified Unverified Partially Verified Partially Verified Partially Verified Partially Verified Unverified Unverified Unverified Unverified Unverified Partially Verified Partially Verified Unverified | | |
| 20-21-328-031-0000 20-21-319-010-0000 20-21-319-010-0000 20-21-315-005-0000 20-21-302-020-0000 20-21-302-020-0000 20-21-302-020-0000 20-22-11-018-0000 20-29-211-018-0000 20-29-208-041-0000 20-28-218-019-0000 20-28-218-019-0000 20-28-217-007-0000 20-28-217-007-0000 20-28-217-007-0000 20-28-217-007-0000 20-28-217-007-0000 20-28-217-007-0000 20-28-217-007-0000 20-28-217-007-0000 20-29-215-036-0000 20-28-210-0000 20-28-210-0000 20-28-210-0000 20-28-210-0000 20-28-210-0000 20-28-210-0000 20-28-210-0000 20-28-210-0000 20-28-210-0000 20-28-106-003-0000 20-21-315-025-0000 20-28-300-0000 20-28-300-0000 20-28-300-0000 20-28-300-0000 20-28-300-0000 | 7036 S STEWART AVE 6930 S PARNELL AVE 7034 S WENTWORTH AVE 6909 S UNION AVE 627 W 68TH ST 7106 S NORMAL BLVD 7009 S HALSTED ST 7249 S CARPENTER ST 7018 S MORGAN ST 7412 S NORMAL AVE 7248 S MAY ST 117 W 73RD ST 7027 S PRINCETON AVE 7331 S HARVARD AVE 6913 S LORONIS BLVD 7420 S VINCENNES AVE 6913 S RACINE AVE 6913 S RACINE AVE 6933 S ELIZABETH ST 7217 S YALE AVE 6933 S ELIZABETH ST 7441 S STEWART AVE 6824 S PEORIA ST 6929 S HARVARD AVE 7133 S NORMAL BLVD 637 W 69TH ST 7513 S RHODES AVE 7532 S HALDETON AVE 7133 S NORMAL BLVD 637 W 69TH ST | Owned by City | C1-2 RT-4 RT-4 RT-4 RT-4 RT-4 RT-4 RT-4 RS-3 RT-4 RS-3 RT-4 RS-3 RT-4 RS-3 RT-4 RS-3 RT-4 RS-3 RT-4 RS-3 RT-4 RS-3 RT-4 RS-3 RT-4 RS-3 RT-4 RT-4 RS-3 RT-4 RT-4 RS-3 RT-4 RT-4 RS-3 RT-4 RT-4 RT-4 RT-4 RT-4 RT-4 RT-4 RT-4 | 6 WEST ENGLEWOOD 6 GREATER GRAND CROSSING 6 ENGLEWOOD 6 ENGLEWOOD 6 GREATER GRAND CROSSING 6 ENGLEWOOD 6 GREATER GRAND CROSSING 6 GREATER GRAND CROSSING 6 GREATER GRAND CROSSING 6 GREATER GRAND CROSSING 6 WEST ENGLEWOOD 6 GREATER GRAND CROSSING 6 ENGLEWOOD 6 GREATER GRAND CROSSING 6 WEST ENGLEWOOD 6 GREATER GRAND CROSSING 6 WEST ENGLEWOOD 6 GREATER GRAND CROSSING 6 ENGLEWOOD 6 GREATER GRAND CROSSING 6 GREATER GRAND CROSSING 6 ENGLEWOOD 6 GREATER GRAND CROSSING 6 ENGLEWOOD 6 GREATER GRAND CROSSING 6 ENGLEWOOD 6 GREATER GRAND CROSSING 6 GREATER GRAND CROSSING 6 ENGLEWOOD 6 GREATER GRAND CROSSING 6 GREATER GRAND CROSSING 6 GREATER GRAND CROSSING 6 ENGLEWOOD | Unverified Partially Verified Unverified Unverified Unverified Partially Verified Partially Verified Partially Verified Partially Verified Unverified | | |
| 20-21-328-031-0000 20-21-319-010-0000 20-21-319-010-0000 20-21-315-005-0000 20-21-315-005-0000 20-21-302-020-0000 20-21-321-004-0000 20-29-211-018-0000 20-29-211-018-0000 20-28-123-019-0000 20-28-123-019-0000 20-28-123-019-0000 20-28-123-019-0000 20-28-213-019-0000 20-28-213-019-0000 20-28-213-019-0000 20-28-213-019-0000 20-28-213-019-0000 20-28-213-019-0000 20-28-213-019-0000 20-28-213-019-0000 20-28-213-019-0000 20-28-213-019-0000 20-28-213-019-0000 20-28-213-019-0000 20-28-213-019-0000 20-28-213-019-0000 20-28-213-019-0000 20-28-213-019-0000 20-28-213-019-0000 20-28-29-024-0000 20-28-309-024-0000 20-28-309-025-0000 20-28-300-025-0000 20-28-300-025-0000 20-28-300-025-0000 20-28-309-055-0000 20-28-309-055-0000 20-28-309-055-0000 20-28-309-055-0000 | 7036 S STEWART AVE 6909 S PARNELL AVE 7034 S WENTWORTH AVE 6909 S UNION AVE 627 W 68TH ST 7106 S NORMAL BLVD 7009 S HALSTED ST 7249 S CARPENTER ST 7118 S MORGAN ST 7412 S NORMAL AVE 7248 S MAY ST 117 W 73RD ST 7027 S PRINCETON AVE 7331 S HARVARD AVE 6916 S LOOMIS BLVD 7420 S VINCENNES AVE 6913 S RACINE AVE 7232 S HALSTED ST 7217 S YALE AVE 6933 S ELIZABETH ST 7441 S STEWART AVE 6824 S PEORIA ST 6824 S PEORIA ST 6929 S HARVARD AVE 7236 S PRINCETON AVE 7313 S RORMAL BLVD 637 W 69TH ST 513 S RORMAL BLVD 637 W 69TH ST | Owned by City | C1-2 RT-4 RT-4 RT-4 RT-4 RT-4 RT-4 RT-4 RS-3 RT-4 RS-3 RS-3 RT-4 RS-3 C1-2 C1-1 B1-2 RT-4 RS-3 RT-4 RS-3 RT-4 RS-3 RT-4 RS-3 RT-4 RS-3 RT-4 RT-4 RS-3 RT-4 RT-4 RS-3 RT-4 RS-3 RT-4 RT-4 RT-4 RT-4 RT-4 RT-4 RT-4 RT-4 | 6 WEST ENGLEWOOD 6 GREATER GRAND CROSSING 6 ENGLEWOOD 6 ERGLEWOOD 6 GREATER GRAND CROSSING 6 ENGLEWOOD 6 GREATER GRAND CROSSING 6 GREATER GRAND CROSSING 6 GREATER GRAND CROSSING 6 GREATER GRAND CROSSING 6 WEST ENGLEWOOD 6 GREATER GRAND CROSSING 6 ENGLEWOOD 6 GREATER GRAND CROSSING 6 WEST ENGLEWOOD 6 GREATER GRAND CROSSING 6 WEST ENGLEWOOD 6 GREATER GRAND CROSSING 6 WEST ENGLEWOOD 6 GREATER GRAND CROSSING 6 ENGLEWOOD 6 ENGLEWOOD 6 ENGLEWOOD 6 ENGLEWOOD 6 WEST ENGLEWOOD | Unverified Partially Verified Unverified Unverified Unverified Partially Verified Partially Verified Partially Verified Partially Verified Unverified Partially Verified Unverified Unverified Unverified Unverified Partially Verified Unverified Partially Verified Unverified Partially Verified Unverified Unverified Unverified | | |
| 20-21-328-031-0000 20-21-319-010-0000 20-21-319-010-0000 20-21-315-005-0000 20-21-315-005-0000 20-21-302-020-0000 20-21-302-020-0000 20-21-321-004-0000 20-29-211-018-0000 20-29-211-018-0000 20-29-208-041-0000 20-28-208-018-0000 20-21-421-003-0000 20-28-217-007-0000 20-28-217-007-0000 20-28-215-019-0000 20-28-225-019-0000 20-28-225-019-0000 20-28-221-003-0000 20-29-215-036-0000 20-28-211-003-0000 20-28-223-014-0000 20-28-223-014-0000 20-28-223-014-0000 20-28-23-015-0000 20-28-23-015-0000 20-28-300-025-0000 20-28-300-025-0000 20-28-300-025-0000 20-28-300-025-0000 20-29-315-024-0000 20-29-315-036-0000 20-29-315-036-0000 20-21-315-025-0000 20-21-315-025-0000 20-21-315-025-0000 20-21-315-025-0000 | 7036 S STEWART AVE 6903 S PARNELL AVE 7034 S WENTWORTH AVE 6909 S UNION AVE 627 W 68TH ST 7106 S NORMAL BLVD 7009 S HALSTED ST 7249 S CARPENTER ST 7018 S MORGAN ST 7412 S NORMAL AVE 7248 S MAY ST 117 W 73RD ST 7027 S PRINCETON AVE 7331 S HARVARD AVE 6916 S LOOMIS BLVD 7420 S VINCENNES AVE 6913 S RACINE AVE 7232 S HALSTED ST 7217 S YALE AVE 6933 S ELIZABETH ST 7441 S STEWART AVE 6824 S PEORIA ST 6829 S HARWARD AVE 7246 S PRINCETON AVE 7331 S NORMAL BLVD 633 S G S S S S S S S S S S S S S S S S S | Owned by City | C1-2 RT-4 RT-4 RT-4 RT-4 RT-4 RT-4 RT-4 RT-4 | 6 WEST ENGLEWOOD 6 GREATER GRAND CROSSING 6 ENGLEWOOD 6 GREATER GRAND CROSSING 6 GREATER GRAND CROSSING 6 GREATER GRAND CROSSING 6 GREATER GRAND CROSSING 6 ENGLEWOOD 6 GREATER GRAND CROSSING 6 ENGLEWOOD 6 GREATER GRAND CROSSING 6 ENGLEWOOD 6 GREATER GRAND CROSSING 6 WEST ENGLEWOOD 6 GREATER GRAND CROSSING 6 ENGLEWOOD 6 WEST ENGLEWOOD 6 WEST ENGLEWOOD 6 WEST ENGLEWOOD | Unverified Partially Verified Unverified Unverified Unverified Partially Verified Partially Verified Partially Verified Partially Verified Unverified Unverified Unverified Partially Verified Partially Verified Unverified | | |
| 20-21-328-031-0000 20-21-319-010-0000 20-21-319-010-0000 20-21-315-005-0000 20-21-302-020-0000 20-21-302-020-0000 20-21-321-004-0000 20-29-211-018-0000 20-29-211-018-0000 20-29-208-041-0000 20-28-123-019-0000 20-28-123-019-0000 20-28-217-007-0000 20-28-217-007-0000 20-28-217-007-0000 20-28-217-007-0000 20-28-217-007-0000 20-28-217-007-0000 20-28-217-007-0000 20-28-217-007-0000 20-29-215-036-0000 20-29-215-036-0000 20-28-230-10-0000 20-28-230-10-0000 20-28-210-0000 20-28-29-109-0000 20-28-29-109-0000 20-28-29-0000 20-28-29-0000 20-28-29-0000 20-28-29-0000 20-28-29-00000 20-28-29-0000 20-28-29-0000 20-28-29-00000 20-28-29-00000 20-28-29-000000 20-28-29-0000000000000000000000000000000 | 7036 S STEWART AVE 6909 S PARNELL AVE 7034 S WENTWORTH AVE 6909 S UNION AVE 627 W 68TH ST 7106 S NORMAL BLVD 7009 S HALSTED ST 7249 S CARPENTER ST 7117 W 73RD ST 7117 W 73 | Owned by City | C1-2 RT-4 RT-4 RT-4 RT-4 RT-4 RT-4 RT-4 RS-3 RT-4 RS-3 RS-3 RT-4 RS-3 C1-2 C1-1 B1-2 RT-4 RS-3 RT-4 RS-3 RT-4 RS-3 RT-4 RS-3 RT-4 RS-3 RT-4 RT-4 RS-3 RT-4 RT-4 RS-3 RT-4 RS-3 RT-4 RT-4 RT-4 RT-4 RT-4 RT-4 RT-4 RT-4 | 6 WEST ENGLEWOOD 6 GREATER GRAND CROSSING 6 ENGLEWOOD 6 ENGLEWOOD 6 GREATER GRAND CROSSING 6 ENGLEWOOD 6 GREATER GRAND CROSSING 6 GREATER GRAND CROSSING 6 GREATER GRAND CROSSING 6 GREATER GRAND CROSSING 6 WEST ENGLEWOOD 6 GREATER GRAND CROSSING 6 ENGLEWOOD 6 GREATER GRAND CROSSING 6 GREATER GRAND CROSSING 6 ENGLEWOOD 6 GREATER GRAND CROSSING 6 WEST ENGLEWOOD 6 GREATER GRAND CROSSING 6 WEST ENGLEWOOD 6 GREATER GRAND CROSSING 6 ENGLEWOOD | Unverified Verified | | |
| 20-21-328-031-0000 20-21-319-010-0000 20-21-319-010-0000 20-21-315-005-0000 20-21-315-005-0000 20-21-302-020-0000 20-21-302-020-0000 20-21-321-004-0000 20-29-211-018-0000 20-29-211-018-0000 20-29-208-041-0000 20-28-208-018-0000 20-21-421-003-0000 20-28-217-007-0000 20-28-217-007-0000 20-28-215-019-0000 20-28-225-019-0000 20-28-225-019-0000 20-28-221-003-0000 20-29-215-036-0000 20-28-211-003-0000 20-28-223-014-0000 20-28-223-014-0000 20-28-223-014-0000 20-28-23-015-0000 20-28-23-015-0000 20-28-300-025-0000 20-28-300-025-0000 20-28-300-025-0000 20-28-300-025-0000 20-29-315-024-0000 20-29-315-036-0000 20-29-315-036-0000 20-21-315-025-0000 20-21-315-025-0000 20-21-315-025-0000 20-21-315-025-0000 | 7036 S STEWART AVE 6903 S PARNELL AVE 7034 S WENTWORTH AVE 6909 S UNION AVE 627 W 68TH ST 7106 S NORMAL BLVD 7009 S HALSTED ST 7249 S CARPENTER ST 7018 S MORGAN ST 7412 S NORMAL AVE 7248 S MAY ST 117 W 73RD ST 7027 S PRINCETON AVE 7331 S HARVARD AVE 6916 S LOOMIS BLVD 7420 S VINCENNES AVE 6913 S RACINE AVE 7232 S HALSTED ST 7217 S YALE AVE 6933 S ELIZABETH ST 7441 S STEWART AVE 6824 S PEORIA ST 6829 S HARWARD AVE 7246 S PRINCETON AVE 7331 S NORMAL BLVD 633 S G S S S S S S S S S S S S S S S S S | Owned by City | C1-2 RT-4 RT-4 RT-4 RT-4 RT-4 RT-4 RT-4 R5-3 RT-4 R5-3 RT-4 R5-3 RT-4 R5-3 RT-4 R5-3 RT-4 R5-3 RT-4 R5-3 RT-4 R5-3 RT-4 R5-3 RT-4 R5-3 RT-4 R5-3 RT-4 R5-3 RT-4 R5-3 RT-4 R5-3 RT-4 R5-3 RT-4 R5-3 RT-4 R5-3 RT-4 R5-3 RT-4 R5-3 RT-4 R5-3 RT-4 R5-3 RT-4 R5-3 RT-4 R5-3 RT-4 R5-3 RT-4 R5-3 RT-4 R5-3 RT-4 R5-3 RT-4 R5-3 RT-4 R5-3 RT-4 R5-3 RT-4 R5-3 RT-4 R5-3 RT-4 R5-3 RT-4 R5-3 RT-4 R5-3 RT-4 R5-3 RT-4 R5-3 RT-4 R5-3 RT-4 R5-3 RT-4 R5-3 RT-4 R5-3 RT-4 R5-3 RT-4 R5-3 RT-4 R5-3 RT-4 R5-3 RT-4 R5-3 RT-4 R5-3 RT-4 R5-3 RT-4 R5-3 RT-4 R5-3 RT-4 R5-3 RT-4 R5-3 RT-4 R5-3 RT-4 R5-3 RT-4 R5-3 RT-4 R5-3 RT-4 R5-3 RT-4 R5-3 RT-4 R5-3 RT-4 R5-3 RT-4 R5-3 RT-4 R5-3 RT-4 R5-3 RT-4 R5-3 RT-4 R5-3 RT-4 R5-3 RT-4 R5-3 RT-4 R5-3 RT-4 R5-3 RT-4 R5-3 RT-4 R5-3 RT-4 R5-3 RT-4 R5-3 RT-4 R5-3 RT-4 R5-3 RT-4 R5-3 RT-4 R5-3 RT-4 R5-3 RT-4 R5-3 RT-4 R5-3 RT-4 R5-3 RT-4 R5-3 RT-4 R5-3 RT-4 R5-3 RT-4 R5-3 RT-4 R5-3 RT-4 R5-3 RT-4 R5-3 RT-4 R5-3 RT-4 R5-3 RT-4 R5-3 RT-4 R5-3 RT-4 R5-3 RT-4 R5-3 RT-4 R5-3 RT-4 R5-3 RT-4 R5-3 RT-4 R5-3 RT-4 R5-3 RT-4 R5-3 RT-4 R5-3 RT-4 R5-3 RT-4 R5-3 RT-4 R5-3 RT-4 R5-3 R5-3 R5-3 R5-3 R5-3 R5-3 R5-3 R5-3 | 6 WEST ENGLEWOOD 6 GREATER GRAND CROSSING 6 ENGLEWOOD 6 GREATER GRAND CROSSING 6 GREATER GRAND CROSSING 6 GREATER GRAND CROSSING 6 GREATER GRAND CROSSING 6 ENGLEWOOD 6 GREATER GRAND CROSSING 6 ENGLEWOOD 6 GREATER GRAND CROSSING 6 ENGLEWOOD 6 GREATER GRAND CROSSING 6 WEST ENGLEWOOD 6 GREATER GRAND CROSSING 6 ENGLEWOOD 6 WEST ENGLEWOOD 6 WEST ENGLEWOOD 6 WEST ENGLEWOOD | Unverified Partially Verified Unverified Unverified Unverified Partially Verified Partially Verified Partially Verified Partially Verified Unverified Unverified Unverified Partially Verified Partially Verified Unverified | | |
| 20-21-328-031-0000 20-21-319-010-0000 20-21-319-010-0000 20-21-315-005-0000 20-21-315-005-0000 20-21-315-005-0000 20-21-321-004-0000 20-29-211-018-0000 20-29-211-018-0000 20-28-123-019-0000 20-28-123-019-0000 20-28-123-019-0000 20-28-123-019-0000 20-28-213-019-0000 20-28-213-019-0000 20-28-213-019-0000 20-28-213-019-0000 20-28-213-019-0000 20-28-213-019-0000 20-28-213-019-0000 20-28-213-019-0000 20-28-213-019-0000 20-28-213-019-0000 20-28-213-019-0000 20-28-213-019-0000 20-28-213-019-0000 20-28-213-019-0000 20-28-213-019-0000 20-28-213-019-0000 20-28-309-025-0000 20-21-315-025-0000 20-21-315-025-0000 20-21-315-025-0000 20-21-315-025-0000 20-21-315-025-0000 20-21-315-025-0000 20-28-123-000-0000 20-28-123-000-0000 20-28-123-000-0000 20-28-123-000-0000 20-28-123-008-0000 | 7036 S STEWART AVE 6909 S PARNELL AVE 7034 S WENTWORTH AVE 6909 S UNION AVE 627 W 68TH ST 7106 S NORMAL BLVD 7009 S HALSTED ST 7249 S CARPENTER ST 7112 S NORMAL BLVD 7249 S CARPENTER ST 7117 W 73RD ST 7117 W 73RD ST 71027 S PRINCETON AVE 7331 S HARVARD AVE 6916 S LOOMIS BLVD 7420 S VINCENNES AVE 6913 S RACINE AVE 7232 S HALSTED ST 7217 S YALE AVE 6933 S ELIZABETH ST 7441 S STEWART AVE 6824 S PEORIA ST 7415 STEWART AVE 6824 S PEORIA ST 7415 S RORMAL BLVD 637 W 69TH ST 7513 S RHODES AVE 7532 S EMERALD AVE 7132 S RACINE AVE 6713 S RORMAL BLVD 673 W 69TH ST 7513 S RHODES AVE 7512 S RACINE AVE 641 W 69TH ST 6717 S SANGAMON ST 7427 S PARNELL AVE | Owned by City | C1-2 RT-4 RT-4 RT-4 RT-4 RT-4 RT-4 RT-4 RS-3 RT-4 RS-3 RT-4 RS-3 C1-2 C1-1 B1-2 RT-4 RS-3 RT-4 RS-3 RT-4 RS-3 RT-4 RS-3 RT-4 RS-3 RT-4 RS-3 RT-4 RS-3 RT-4 RS-3 RT-4 RS-3 RT-4 RS-3 RT-4 RS-3 RT-4 RS-3 RT-4 RS-3 RT-4 RS-3 RT-4 RS-3 RT-4 RS-3 RT-4 RS-3 RT-4 RS-3 RT-4 RS-3 RT-4 RS-3 RT-4 RS-3 RT-4 RS-3 RT-4 RS-3 RT-4 RS-3 RT-4 RS-3 RT-4 RS-3 RT-4 RS-3 RT-4 RS-3 RT-4 RS-3 RT-4 RS-3 RT-4 RS-3 RT-4 RS-3 RT-4 RS-3 RT-4 RS-3 RT-4 RS-3 RT-4 RS-3 RT-4 RS-3 RT-4 RS-3 RT-4 RS-3 RT-4 RS-3 RT-4 RS-3 RT-4 RS-3 RT-4 RS-3 RT-4 RS-3 RT-4 RS-3 RT-4 RS-3 RT-4 RS-3 RT-4 RS-3 RT-4 RS-3 RT-4 RS-3 RT-4 RS-3 RT-4 RS-3 RT-4 RS-3 RT-4 RS-3 RT-4 RS-3 RT-4 RS-3 RT-4 RS-3 RT-4 RS-3 RT-4 RT-4 RT-4 RT-4 RT-4 RT-4 RT-4 RT-4 | 6 WEST ENGLEWOOD 6 GREATER GRAND CROSSING 6 ENGLEWOOD 6 GREATER GRAND CROSSING 6 GREATER GRAND CROSSING 6 GREATER GRAND CROSSING 6 GREATER GRAND CROSSING 6 ENGLEWOOD 6 GREATER GRAND CROSSING 6 GREATER GRAND CROSSING 6 ENGLEWOOD 6 GREATER GRAND CROSSING 6 GREATER GRAND CROSSING 6 ENGLEWOOD 6 GREATER GRAND CROSSING 6 ENGLEWOOD | Unverified Partially Verified Unverified Unverified Unverified Partially Verified Partially Verified Partially Verified Partially Verified Unverified Partially Verified Unverified | | |
| 20-21-328-031-0000 20-21-319-010-0000 20-21-319-010-0000 20-21-315-005-0000 20-21-315-005-0000 20-21-302-020-0000 20-21-315-005-0000 20-21-321-004-0000 20-29-211-018-0000 20-29-211-018-0000 20-29-208-041-0000 20-28-208-018-0000 20-28-208-018-0000 20-28-214-21-003-0000 20-28-217-007-0000 20-28-215-019-0000 20-28-215-019-0000 20-28-215-036-0000 20-28-211-003-0000 20-28-211-003-0000 20-28-211-003-0000 20-28-211-003-0000 20-28-211-003-0000 20-28-211-003-0000 20-28-211-003-0000 20-28-213-003-0000 20-28-213-003-0000 20-28-300-025-0000 20-28-300-025-0000 20-28-300-025-0000 20-28-113-025-0000 20-28-113-025-0000 20-28-113-025-0000 20-28-310-034-0000 20-28-310-034-0000 20-28-310-034-0000 20-28-310-034-0000 20-28-310-034-0000 20-28-310-034-0000 20-28-310-034-0000 20-28-113-034-0000 20-28-113-034-0000 20-28-113-034-0000 20-28-113-004-0000 20-28-113-004-0000 20-28-113-004-0000 20-28-113-004-0000 20-28-113-004-0000 20-28-113-004-0000 20-28-113-004-0000 20-28-113-004-0000 20-28-113-004-0000 20-28-113-004-0000 20-28-113-004-0000 | 7036 S STEWART AVE 6903 S PARNELL AVE 7034 S WENTWORTH AVE 6909 S UNION AVE 627 W 68TH ST 7106 S NORMAL BLVD 7009 S HALSTED ST 7249 S CARPENTER ST 7018 S MORGAN ST 7412 S NORMAL AVE 7248 S MAY ST 117 W 73RD ST 7027 S PRINCETON AVE 7331 S HARVARD AVE 6916 S LOOMIS BLVD 7420 S VINCENNES AVE 6913 S RACINE AVE 7232 S HALSTED ST 7217 S YALE AVE 6933 S ELIZABETH ST 7441 S STEWART AVE 6824 S PEORIA ST 6829 S HARVARD AVE 7213 S NORMAL BLVD 6737 S SELIZABETH ST 7441 S STEWART AVE 6824 S PEORIA ST 6824 S PEORIA ST 6829 S HARVARD AVE 7213 S NORMAL BLVD 637 W 69TH ST 7513 S RHODES AVE 7532 S EMERALD AVE 7532 S EMERALD AVE 7122 S RACINE AVE 641 W 69TH ST 7513 S SANGAMON ST 7427 S SANGAMON ST 7427 S SANGAMON ST 7427 S PARNELL AVE 337 W 70TH ST | Owned by City | C1-2 RT-4 RT-4 RT-4 RT-4 RT-4 RT-4 RT-4 RS-3 RS-3 RS-3 RS-3 RS-3 RS-3 RS-3 RT-4 RT-4 RT-4 RT-4 RS-3 RT-4 RT-4 RT-4 RS-3 RT-4 RT-4 RT-4 RT-4 RT-4 RT-4 RT-4 RT-4 | 6 WEST ENGLEWOOD 6 GREATER GRAND CROSSING 6 ENGLEWOOD 6 GREATER GRAND CROSSING 6 GREATER GRAND CROSSING 6 GREATER GRAND CROSSING 6 GREATER GRAND CROSSING 6 ENGLEWOOD 6 ENGLEWOOD 6 GREATER GRAND CROSSING 6 ENGLEWOOD 6 GREATER GRAND CROSSING 6 ENGLEWOOD 6 ENGLEWOOD 6 ENGLEWOOD 6 ENGLEWOOD 6 ENGLEWOOD 6 GREATER GRAND CROSSING 6 ENGLEWOOD 6 ENGLEWOOD 6 GREATER GRAND CROSSING | Unverified Partially Verified Unverified Unverified Unverified Partially Verified Partially Verified Partially Verified Partially Verified Unverified Partially Verified Unverified Partially Verified Unverified Partially Verified Unverified | | |

| 20-29-215-035-0000 20-20-321-019-0000 | | | | | | |
|---------------------------------------------------------------------------------------------------------------------------------------------------------------------------------------------------------------------------------------------------------------------------------------------------------------------------------------------------------------------------------------------------------------------------------------------------------------------------------------------------------------------------------------------------------------------------------------------------------------------------------------------------------------------------------------------------------------------------------------------------------------------------------------------------------------------------------------------------------------------------------------------------------------------------|------------------------------------------------------------------------------------------------------------------------------------------------------------------------------------------------------------------------------------------------------------------------------------------------------------------------------------------------------------------------------------------------------------------------------------------------------------------------------------------------------------------------------------------------------------------------------------------------------------------------------------------------------------------------------|---------------------------------------------------------------------------------------------------------------------------------------------------------------------------------------------------------------------------------------------------------------------------------------------------------------------------------------------------------------------------------------------------------------------------------------------------------------------------------------------------------------------------------------------------------------------------------------------------------------------------------------------------------------------------------------------------------------------------------------------------------------------------------------------------------------------------------------------------------------------------------------------------------------------------------|----------------------------------------------------------------------------------------------------------------------------------------------------------------------------------------------|--------------------------------------------------------------------------------------------------------------------------------------------------------------------------------------------------------------------------------------------------------------------------------------------------------------------------------------------------------------------------------------------------------------------------------------------------------------------------------------------------------------------------------------------------------------------------------------------------------------------------------------------------------------------------------------------------------------------------------------------------------------------------------------------------------------------------------------------------------------------------------------------------------------|---------------------------------------------------------------------------------------------------------------------------------------------------------------------------------------------------------------------------------------------------------------------------------------------------------------------------------------------------------------------------------------------------------------------------------------------------------------------------------------------------------------------------------------------------------------------------------------------------------------------------------------------------------|--------|
| | 7230 S HALSTED ST | Owned by City - | B1-2 | 6 ENGLEWOOD | Partially Verified | |
| | 6947 S ADA ST | Owned by City - | RS-3 | 6 WEST ENGLEWOOD | Unverified | |
| 20-21-325-012-0000 | 7038 S PARNELL AVE | Owned by City - | RT-4 | 6 ENGLEWOOD | Partially Verified | |
| 20-29-109-048-0000 | 1230 W 72ND ST | Owned by City - | RS-2 | 6 WEST ENGLEWOOD | Unverified | |
| 20-28-309-001-0000 | 7603 S UNION AVE | Owned by City - | RS-3 | 6 AUBURN GRESHAM | Partially Verified | |
| 20-21-310-014-0000 | 6836 S PARNELL AVE | Owned by City - | RT-4 | 6 ENGLEWOOD | Partially Verified | |
| 20-29-215-008-0000 | 7221 S GREEN ST | Owned by City - | RS-3 | 6 ENGLEWOOD | Unverified | |
| 20-21-307-019-0000 | 6800 S UNION AVE | Owned by City - | RT-4 | 6 ENGLEWOOD | Unverified | |
| 20-20-323-033-0000 | 6948 S RACINE AVE | Owned by City - | B1-1 | 6 WEST ENGLEWOOD | Partially Verified | |
| 20-21-412-010-0000 | 6931 S HARVARD AVE | Owned by City - | RT-4 | 6 GREATER GRAND CROSSING | Unverified | _ |
| 20-21-310-007-0000 | 6821 S PARNELL AVE | Owned by City - | RT-4 | 6 ENGLEWOOD | Unverified | _ |
| 20-28-123-002-0000 | 7405 S PARNELL AVE | Owned by City - | RS-3 | 6 ENGLEWOOD | Unverified | |
| 20-20-419-012-0000 | 6913 S CARPENTER ST | Owned by City - | RS-3 | 6 ENGLEWOOD | Unverified | |
| 20-22-300-027-0000 | 6736 S WABASH AVE | Owned by City - | RS-3 | 6 GREATER GRAND CROSSING | Unverified | _ |
| 20-21-422-002-0000 | 7003 S YALE AVE | Owned by City - | RT-4 | 6 GREATER GRAND CROSSING | Partially Verified | |
| 20-20-407-019-0000 | 841 W 68TH ST | Owned by City - | RS-3 | 6 ENGLEWOOD | Partially Verified | |
| 20-21-314-005-0000 | 6856 S EMERALD AVE | Owned by City - | B3-2 | 6 ENGLEWOOD | Partially Verified | |
| 20-21-326-001-0000 | 7003 S PARNELL AVE | | RT-4 | 6 ENGLEWOOD | Partially Verified | |
| 20-21-411-003-0000 | 6913 S STEWART AVE | Owned by City - Owned by City - | RT-4 | 6 ENGLEWOOD | Partially Verified | |
| 20-21-411-003-0000 | 6942 S LOOMIS BLVD | | RS-3 | 6 WEST ENGLEWOOD | Partially Verified | |
| 20-22-312-029-0000 | 19 E 69TH ST | Owned by City - Owned by City - | RS-3 | 6 GREATER GRAND CROSSING | Unverified | |
| 20-28-306-025-0000 | 7538 S STEWART AVE | Owned by City - | RT-4 | 6 GREATER GRAND CROSSING | Unverified | |
| 20-29-109-034-0000 | 1264 W 72ND ST | Owned by City - | RS-2 | 6 WEST ENGLEWOOD | Unverified | |
| 20-21-414-022-0000 | 6924 S WENTWORTH AVE | Owned by City - | PD 137 | 6 GREATER GRAND CROSSING | Partially Verified | |
| 20-21-316-028-0000 | 6938 S WALLACE ST | Owned by City - | RS-3 | 6 ENGLEWOOD | Unverified | |
| 20-29-202-043-0000 | 7150 S CARPENTER ST | Owned by City - | RS-3 | 6 ENGLEWOOD | Partially Verified | |
| 20-28-109-009-0000 | 7225 S EMERALD AVE | Owned by City - | RS-3 | 6 ENGLEWOOD | Unverified | |
| 20-20-321-021-0000 | 6951 S ADA ST | Owned by City - | RS-3 | 6 WEST ENGLEWOOD | Unverified | |
| 20-21-315-008-0000 | 6915 S UNION AVE | Owned by City - | RS-3 | 6 ENGLEWOOD | Unverified | |
| 20-22-306-037-0000 | 6846 S WABASH AVE | Owned by City - | RS-3 | 6 GREATER GRAND CROSSING | Partially Verified | |
| 20-22-308-037-0000 | 6818 S PARNELL AVE | Owned by City - | RT-4 | 6 ENGLEWOOD | Partially Verified | - |
| 20-29-119-006-0000 | 1267 W 72ND PL | Owned by City - | RS-2 | 6 WEST ENGLEWOOD | Unverified | |
| | | | | | Unverified | |
| 20-21-314-013-0000 20-28-108-011-0000 | 6935 S EMERALD AVE 7227 S HALSTED ST | Owned by City - Owned by City - | RS-3 B1-2 | 6 ENGLEWOOD 6 ENGLEWOOD | Unverified | - |
| | 6960 S ST LAWRENCE AVE | | | | | - |
| 20-22-416-019-0000 | 7251 S CARPENTER ST | Owned by City - | M1-2 | 6 GREATER GRAND CROSSING 6 ENGLEWOOD | Partially Verified Unverified | - |
| 20-29-211-019-0000 | | Owned by City - Owned by City - | RS-3 RT-4 | 6 GREATER GRAND CROSSING | Partially Verified | - |
| 20-21-424-007-0000 | 7000 S VINCENNES AVE | | RT-4 | | | - |
| 20-21-328-019-0000 | 7055 S EGGLESTON AVE | Owned by City - | | 6 ENGLEWOOD | Unverified | - |
| 20-21-408-039-0000 | 6854 S LAFAYETTE AVE | Owned by City - | C1-2 | 6 GREATER GRAND CROSSING | Partially Verified | - |
| 20-21-414-024-0000 | 6936 S WENTWORTH AVE | Owned by City - | C1-2 | 6 GREATER GRAND CROSSING | Partially Verified | - |
| 20-20-407-045-0000 | 6758 S HALSTED ST | Owned by City - | B3-2 | 6 ENGLEWOOD | Unverified | - |
| 20-28-208-012-0000 | 7243 S STEWART AVE | Owned by City - | RT-4 | 6 GREATER GRAND CROSSING | Unverified | - |
| 20-21-327-023-0000 | 7014 S EGGLESTON AVE | Owned by City - | RT-4 | 6 ENGLEWOOD | Unverified | - |
| 20-29-211-021-0000 | 7255 S CARPENTER ST | Owned by City - | RS-3 | 6 ENGLEWOOD | Unverified | - |
| 20-21-319-009-0000 | 6933 S NORMAL BLVD | Owned by City - | RT-4 | 6 ENGLEWOOD | Partially Verified | - |
| 20-21-413-033-0000 | 6920 S PRINCETON AVE | Owned by City - | PD 137 | 6 GREATER GRAND CROSSING | Unverified | - |
| 20-28-108-008-0000 | 7221 S HALSTED ST | Owned by City - | B1-2 | 6 ENGLEWOOD | Unverified | - |
| 20-21-310-016-0000 | 6810 S PARNELL AVE | Owned by City - | RT-4 RS-3 | 6 ENGLEWOOD 6 ENGLEWOOD | Unverified Unverified | - |
| 20-20-417-010-0000 | 6923 S MAY ST | Owned by City - | | | | - |
| 20-20-226-045-0000 20-20-406-038-0000 | 1032 W MARQUETTE RD 6740 S PEORIA ST | Owned by City - Owned by City - | RS-3 RS-3 | 6 ENGLEWOOD | Unverified | - |
| | | | | 6 ENGLEWOOD | Partially Verified | - |
| 20-29-214-038-0000 | 7236 S GREEN ST | Owned by City - | RS-3 | 6 ENGLEWOOD | Unverified | - |
| 20-28-108-017-0000 | 7247 S HALSTED ST | Owned by City - | B1-2 | 6 ENGLEWOOD | Unverified | - |
| 20-28-100-034-0000 | 7144 S EMERALD AVE | Owned by City - | RS-3 | 6 ENGLEWOOD | Partially Verified | - |
| 20-20-431-003-0000 | 7007 S GREEN ST | Owned by City - | RT-4 | 6 ENGLEWOOD | Unverified | - |
| 20-21-422-004-0000 | 7005 S YALE AVE | Owned by City - | RT-4 | 6 GREATER GRAND CROSSING | Partially Verified | - |
| 25-03-214-006-0000 | 617 E 88TH PL | Owned by City - | RS-2 | 6 CHATHAM | Unverified | - |
| 20-29-215-040-0000 | 7246 S HALSTED ST | Owned by City - | B1-2 | 6 ENGLEWOOD | Unverified | - |
| 20-21-321-005-0000 | 7011 S HALSTED ST | Owned by City - | B1-2 | 6 ENGLEWOOD | Partially Verified | - |
| 20-21-420-010-0000 | 335 W 70TH ST | Owned by City - | M1-2 | 6 GREATER GRAND CROSSING | Partially Verified | - |
| 20-29-207-021-0000 | 7153 S GREEN ST | Owned by City - | RS-3 | 6 ENGLEWOOD | Partially Verified | - |
| 20-29-215-026-0000 | 7204 S HALSTED ST | Owned by City - | B1-2 | 6 ENGLEWOOD | Unverified | - |
| 20-20-417-034-0000 | 6930 S ABERDEEN ST 7427 S LANGLEY AVE | Owned by City - | RS-3 | 6 ENGLEWOOD | Unverified | - |
| 20-27-230-011-0000 | | Owned by City - | RS-3 RT-4 | 6 GREATER GRAND CROSSING | Partially Verified | - |
| 20-28-105-002-0000 | 7111 S PARNELL AVE | Owned by City - | | 6 ENGLEWOOD 6 ENGLEWOOD | Partially Verified Unverified | - |
| 20-21-306-013-0000 20-21-324-036-0000 | 6839 S HALSTED ST 7048 S WALLACE ST | Owned by City - Owned by City - | B1-2 RS-3 | 6 ENGLEWOOD | Partially Verified | - |
| 20-21-324-036-0000 | 7352 S STEWART AVE | Owned by City - | RT-4 | | | - |
| 20-20-321-022-0000 | 6953 S ADA ST | | 171-4 | | | |
| | | | pc o | 6 ENGLEWOOD | Unverified | |
| | 701E C ELIZADETH CT | Owned by City - | RS-3 | 6 WEST ENGLEWOOD | Partially Verified | - - |
| 20-20-331-006-0000 | 7015 S ELIZABETH ST 6915 S MAY ST | Owned by City - | RS-3 | 6 WEST ENGLEWOOD 6 WEST ENGLEWOOD | Partially Verified Unverified | |
| 20-20-331-006-0000 20-20-417-006-0000 | 6915 S MAY ST | Owned by City - Owned by City - | RS-3 RS-3 | 6 WEST ENGLEWOOD 6 WEST ENGLEWOOD 6 ENGLEWOOD | Partially Verified Unverified Unverified | |
| 20-20-331-006-0000 20-20-417-006-0000 20-20-319-040-0000 | 6915 S MAY ST 6942 S LOOMIS BLVD | Owned by City - Owned by City - Owned by City - | RS-3 RS-3 RS-3 | 6 WEST ENGLEWOOD 6 WEST ENGLEWOOD 6 ENGLEWOOD 6 WEST ENGLEWOOD | Partially Verified Unverified Unverified Unverified | |
| 20-20-331-006-0000 20-20-417-006-0000 20-20-319-040-0000 20-21-323-027-0000 | 6915 S MAY ST 6942 S LOOMIS BLVD 7012 S LOWE AVE | Owned by City - Owned by City - Owned by City - Owned by City - | RS-3 RS-3 | 6 WEST ENGLEWOOD 6 WEST ENGLEWOOD 6 ENGLEWOOD 6 WEST ENGLEWOOD 6 ENGLEWOOD | Partially Verified Unverified Unverified Unverified Unverified | |
| 20-20-331-006-0000 20-20-417-006-0000 20-20-319-040-0000 | 6915 S MAY ST 6942 S LOOMIS BLVD 7012 S LOWE AVE 6955 S MAY ST | Owned by City - | RS-3 RS-3 RS-3 RS-3 | 6 WEST ENGLEWOOD 6 WEST ENGLEWOOD 6 ENGLEWOOD 6 WEST ENGLEWOOD | Partially Verified Unverified Unverified Unverified | |
| 20-20-331-006-0000 20-20-417-006-0000 20-20-319-040-0000 20-21-323-027-0000 20-20-417-021-0000 20-21-411-035-0000 | 6915 S MAY ST 6942 S LOOMIS BLVD 7012 S LOWE AVE 6955 S MAY ST 6948 S HARVARD AVE | Owned by City - | RS-3 RS-3 RS-3 RS-3 RS-3 RT-4 | 6 WEST ENGLEWOOD 6 WEST ENGLEWOOD 6 WEST ENGLEWOOD 6 WEST ENGLEWOOD 6 ENGLEWOOD 6 ENGLEWOOD 6 ENGLEWOOD | Partially Verified Unverified Unverified Unverified Unverified Unverified Unverified | |
| 20-20-331-006-0000 20-20-417-006-0000 20-20-319-040-0000 20-21-323-027-0000 20-20-417-021-0000 | 6915 S MAY ST 6942 S LOOMIS BLVD 7012 S LOWE AVE 6955 S MAY ST 6948 S HARVARD AVE 6735 S STEWART AVE | Owned by City - | RS-3 RS-3 RS-3 RS-3 RS-3 RT-4 RT-4 | 6 WEST ENGLEWOOD 6 WEST ENGLEWOOD 6 ENGLEWOOD 6 WEST ENGLEWOOD 6 ENGLEWOOD 6 ENGLEWOOD 6 ENGLEWOOD 6 ENGLEWOOD 6 ENGLEWOOD 6 ENGLEWOOD | Partially Verified Unverified Unverified Unverified Unverified Unverified | |
| 20-20-331-006-0000 20-20-417-006-0000 20-20-319-040-0000 20-21-323-027-0000 20-20-417-021-0000 20-21-411-035-0000 20-21-400-041-0000 20-28-122-003-0000 | 6915 S MAY ST 6942 S LOOMIS BLVD 7012 S LOWE AVE 6955 S MAY ST 6948 S HARVARD AVE 6735 S STEWART AVE 7404 S PARNELL AVE | Owned by City - | RS-3 RS-3 RS-3 RS-3 RS-3 RT-4 RT-4 RS-3 | 6 WEST ENGLEWOOD 6 WEST ENGLEWOOD 6 ENGLEWOOD 6 WEST ENGLEWOOD 6 ENGLEWOOD | Partially Verified Unverified Unverified Unverified Unverified Unverified Unverified Unverified Unverified | |
| 20-20-331-006-0000 20-20-417-006-0000 20-20-319-040-0000 20-21-323-027-0000 20-20-417-021-0000 20-21-411-035-0000 20-21-400-041-0000 20-28-122-003-0000 20-20-323-005-0000 | 6915 S MAY ST 6942 S LOOMIS BLVD 7012 S LOWE AVE 6955 S MAY ST 6948 S HARVARD AVE 6735 S STEWART AVE 7404 S PARNELL AVE 6917 S ELIZABETH ST | Owned by City | RS-3 RS-3 RS-3 RS-3 RS-3 RT-4 RT-4 RS-3 RS-3 | 6 WEST ENGLEWOOD 6 WEST ENGLEWOOD 6 ENGLEWOOD 6 WEST ENGLEWOOD 6 WEST ENGLEWOOD 6 WEST ENGLEWOOD | Partially Verified Unverified Partially Verified | |
| 20-20-331-006-0000 20-20-417-005-0000 20-20-319-040-0000 20-21-323-027-0000 20-20-417-021-0000 20-21-410-355-0000 20-21-410-0010 20-28-122-003-0000 20-27-228-025-0000 20-27-228-025-0000 | 6915 S MAY ST 6942 S LOOMIS BLVD 7012 S LOWE AVE 6955 S MAY ST 6948 S HARVARD AVE 6735 S STEWART AVE 7404 S PARNELL AVE | Owned by City | RS-3 RS-3 RS-3 RS-3 RS-3 RT-4 RT-4 RS-3 | 6 WEST ENGLEWOOD 6 WEST ENGLEWOOD 6 ENGLEWOOD 6 WEST ENGLEWOOD 6 OWEST ENGLEWOOD 6 WEST ENGLEWOOD 6 GREATER GRAND CROSSING | Partially Verified Unverified Unverified Unverified Unverified Unverified Unverified Unverified Unverified | |
| 20-20-331-006-0000 20-20-417-005-0000 20-20-419-040-0000 20-21-323-027-0000 20-20-417-021-0000 20-21-411-035-0000 20-21-400-041-0000 20-28-122-003-0000 20-20-323-005-0000 20-27-228-020-0000 20-21-306-009-0000 | 6915 S MAY ST 6942 S LOOMIS BLVD 7012 S LOWE AVE 6955 S MAY ST 6948 S HARVARD AVE 6735 S STEWART AVE 7404 S PARNELL AVE 6917 S ELIZABETH ST 7406 S CHAMPLAIN AVE 6831 S HALSTED ST | Owned by City - | RS-3 RS-3 RS-3 RS-3 RS-3 RT-4 RT-4 RS-3 RS-3 RS-3 B1-2 | 6 WEST ENGLEWOOD 6 WEST ENGLEWOOD 6 ENGLEWOOD 6 WEST ENGLEWOOD 6 GEGEWOOD 6 WEST ENGLEWOOD 6 GREATER GRAND CROSSING 6 ENGLEWOOD | Partially Verified Unverified Unverified Unverified Unverified Unverified Unverified Unverified Unverified Unverified Partially Verified Unverified Unverified Unverified Unverified Unverified Unverified Unverified | |
| 20-20-331-006-0000 20-20-417-006-0000 20-20-319-040-0000 20-21-323-027-0000 20-21-411-035-0000 20-21-411-035-0000 20-21-400-041-0000 20-28-122-003-0000 20-27-228-020-0000 20-27-228-020-0000 20-28-107-017-0000 | 6915 S MAY ST 6942 S LOOMIS BLVD 7012 S LOWE AVE 6955 S MAY ST 6948 S HARVARD AVE 6735 S STEWART AVE 7404 S PARNELL AVE 6917 S ELIZABETH ST 7406 S CHAMPLAIN AVE 6831 S HALSTED S T 7145 S EGGLESTON AVE | Owned by City | RS-3 RS-3 RS-3 RS-3 RT-4 RT-4 RS-3 RS-3 RS-3 B1-2 RT-4 | 6 WEST ENGLEWOOD 6 WEST ENGLEWOOD 6 ENGLEWOOD 6 WEST ENGLEWOOD 6 ENGLEWOOD 6 ENGLEWOOD 6 ENGLEWOOD 6 ENGLEWOOD 6 ENGLEWOOD 6 WEST ENGLEWOOD 6 WEST ENGLEWOOD 6 GEATER GRAND CROSSING 6 ENGLEWOOD 6 ENGLEWOOD 6 ENGLEWOOD 6 ENGLEWOOD 6 ENGLEWOOD | Partially Verified Unverified Unverified Unverified Unverified Unverified Unverified Unverified Unverified Unverified Partially Verified Unverified Unverified Unverified Unverified Unverified Unverified Unverified Unverified | |
| 20-20-331-006-0000 20-20-417-005-0000 20-20-419-040-0000 20-21-323-027-0000 20-20-417-021-0000 20-21-411-035-0000 20-21-400-041-0000 20-28-122-003-0000 20-20-323-005-0000 20-27-228-020-0000 20-21-306-009-0000 | 6915 S MAY ST 6942 S LOOMIS BLVD 7012 S LOWE AVE 6955 S MAY ST 6948 S HARVARD AVE 6735 S STEWART AVE 7404 S PARNELL AVE 6917 S ELIZABETH ST 7406 S CHAMPLAIN AVE 6831 S HALSTED ST | Owned by City | RS-3 RS-3 RS-3 RS-3 RS-3 RT-4 RT-4 RS-3 RS-3 RS-3 B1-2 | 6 WEST ENGLEWOOD 6 WEST ENGLEWOOD 6 ENGLEWOOD 6 WEST ENGLEWOOD 6 GEGEWOOD 6 WEST ENGLEWOOD 6 GREATER GRAND CROSSING 6 ENGLEWOOD | Partially Verified Unverified Unverified Unverified Unverified Unverified Unverified Unverified Unverified Unverified Partially Verified Partially Verified Unverified Unverified | |
| 20-20-331-006-0000 20-20-417-005-0000 20-20-319-040-0000 20-21-323-027-0000 20-20-417-021-0000 20-21-410-35-0000 20-21-400-041-0000 20-28-122-003-0000 20-27-228-020-0000 20-21-306-009-0000 20-21-306-009-0000 20-21-408-038-0000 | 6915 S MAY ST 6942 S LOOMIS BLVD 7012 S LOWE AVE 6955 S MAY ST 6948 S HARVARD AVE 6735 S STEWART AVE 7404 S PARNELL AVE 69317 S ELIZABETH ST 7406 S CHAMPLAIN AVE 6831 S HALSTEO ST 1435 S EGGLESTON AVE 6852 S LAFAYETTE AVE | Owned by City | RS-3 RS-3 RS-3 RS-3 RS-3 RT-4 RT-4 RS-3 RS-3 RS-3 RS-3 RS-3 RS-3 RS-3 RS-3 | 6 WEST ENGLEWOOD 6 WEST ENGLEWOOD 6 GEATER GRAND CROSSING 6 ENGLEWOOD 6 GREATER GRAND CROSSING 6 ENGLEWOOD 6 GREATER GRAND CROSSING 6 ENGLEWOOD 6 GREATER GRAND CROSSING | Partially Verified Unverified Partially Verified Unverified Unverified Unverified Partially Verified Partially Verified Partially Verified | |
| 20-20-331-006-0000 20-20-417-005-0000 20-20-417-005-0000 20-21-323-027-0000 20-20-417-021-0000 20-21-411-035-0000 20-21-410-035-0000 20-28-122-003-0000 20-20-323-005-0000 20-27-228-020-0000 20-21-306-009-0000 20-28-107-017-0000 20-21-305-0000 20-21-325-006-0000 | 6915 S MAY ST 6942 S LOOMIS BLVD 7012 S LOWE AVE 6955 S MAY ST 6948 S HARVARD AVE 6735 S STEWART AVE 7404 S PARNELL AVE 6917 S ELIZABETH ST 7406 S CHAMPLAIN AVE 6831 S HALSTED ST 7145 S EGGLESTON AVE 6825 S LAFAVETE AVE 7018 S PARNELL AVE | Owned by City | RS-3 RS-3 RS-3 RS-3 RT-4 RT-4 RS-3 RS-3 RS-3 B1-2 RT-4 | 6 WEST ENGLEWOOD 6 WEST ENGLEWOOD 6 ENGLEWOOD 6 WEST ENGLEWOOD 6 WEST ENGLEWOOD 6 GREATER GRAND CROSSING 6 ENGLEWOOD 6 GREATER GRAND CROSSING 6 GREATER GRAND CROSSING 6 GREATER GRAND CROSSING 6 ENGLEWOOD | Partially Verified Unverified Unverified Unverified Unverified Unverified Unverified Unverified Unverified Partially Verified Partially Verified Unverified | |
| 20-20-331-006-0000 20-20-417-006-0000 20-20-319-040-0000 20-21-323-027-0000 20-20-417-021-0000 20-21-411-035-0000 20-21-410-035-0000 20-28-122-003-0000 20-27-228-020-0000 20-27-228-020-0000 20-21-306-009-0000 20-21-306-009-0000 20-21-315-032-0000 20-21-325-006-0000 20-21-325-006-0000 | 6915 S MAY ST 6942 S LOOMIS BLVD 7012 S LOWE AVE 6955 S MAY ST 6948 S HARWARD AVE 6735 S STEWART AVE 7404 S PARNELL AVE 6917 S ELIZABETH ST 7406 S CHAMPLAIN AVE 6831 S HALSTED ST 7145 S EGGLESTON AVE 6852 S LAFAYETTE AVE 7018 S PARNELL AVE 6950 S WALLACE ST | Owned by City | RS-3 RS-3 RS-3 RS-3 RT-4 RT-4 RS-3 RS-3 RS-3 B1-2 RT-4 RS-3 RT-4 RS-3 | 6 WEST ENGLEWOOD 6 WEST ENGLEWOOD 6 WEST ENGLEWOOD 6 GEATER GRAND CROSSING 6 ENGLEWOOD | Partially Verified Unverified Unverified Unverified Unverified Unverified Unverified Unverified Unverified Partially Verified Partially Verified Unverified | |
| 20-20-331-006-0000 20-20-417-005-0000 20-20-319-040-0000 20-21-323-027-0000 20-20-417-021-0000 20-21-410-355-000 20-21-400-041-0000 20-28-122-003-0000 20-21-306-009-0000 20-21-306-009-0000 20-21-308-007-017-0000 20-21-325-006-0000 20-21-325-006-0000 20-21-325-006-0000 20-21-325-006-0000 20-21-31-0000000 20-21-31-0000000000000000000000000000000 | 6915 S MAY ST 6942 S LOOMIS BLVD 7012 S LOWE AVE 6955 S MAY ST 6948 S HARVARD AVE 6735 S STEWART AVE 7404 S PARNELL AVE 6917 S ELIZABETH ST 7406 S CHAMPLAIN AVE 6831 S HALSTED ST 7445 S EGGLESTON AVE 6832 S LAFAYETTE AVE 7018 S PARNELL AVE 6950 S WALLACE ST 1005 W 697H ST | Owned by City | RS-3 RS-3 RS-3 RS-3 RS-3 RT-4 RT-4 RS-3 RS-3 RS-3 RS-3 RT-4 RS-3 RT-4 RS-3 RS-3 RS-3 | 6 WEST ENGLEWOOD 6 WEST ENGLEWOOD 6 WEST ENGLEWOOD 6 GEATER GRAND CROSSING 6 ENGLEWOOD 6 GREATER GRAND CROSSING 6 ENGLEWOOD 6 ENGLEWOOD 6 ENGLEWOOD | Partially Verified Unverified Partially Verified Partially Verified Unverified Unverified Unverified Unverified Unverified Unverified Unverified Partially Verified Unverified Unverified Partially Verified Partially Verified | |
| 20-20-331-006-0000 20-20-417-005-0000 20-20-319-040-0000 20-21-323-027-0000 20-20-417-021-0000 20-21-410-031-0000 20-21-400-041-0000 20-28-122-003-0000 20-21-306-009-0000 20-21-306-009-0000 20-21-306-009-0000 20-21-325-006-0000 20-21-316-032-0000 20-21-325-006-0000 20-21-316-032-0000 20-21-325-006-0000 20-21-324-038-0000 20-21-324-038-0000 20-21-324-038-0000 | 6915 S MAY ST 6942 S LOOMIS BLVD 7012 S LOWE AVE 6955 S MAY ST 6948 S HARVARD AVE 6735 S STEWART AVE 7404 S PARNELL AVE 6917 S ELIZABETH ST 7406 S CHAMPLAIN AVE 6831 S HALSTED ST 7145 S EGGLESTON AVE 6852 S LAFAVETTE AVE 7018 S PARNELL AVE 6950 S WALLACE ST 7008 S WALLACE ST | Owned by City | RS-3 RS-3 RS-3 RS-3 RT-4 RT-4 RS-3 RS-3 B1-2 RT-4 RS-3 RT-4 RS-3 RT-4 RS-3 RS-3 RS-3 RS-3 | 6 WEST ENGLEWOOD 6 WEST ENGLEWOOD 6 WEST ENGLEWOOD 6 GREATER GRAND CROSSING 6 ENGLEWOOD 6 GREATER GRAND CROSSING 6 ENGLEWOOD 6 ENGLEWOOD 6 GREATER GRAND CROSSING 6 ENGLEWOOD | Partially Verified Unverified Unverified Unverified Unverified Unverified Unverified Unverified Unverified Unverified Partially Verified Partially Verified Unverified | |
| 20-20-331-006-0000 20-20-417-006-0000 20-20-319-040-0000 20-21-323-027-0000 20-20-417-021-0000 20-21-411-035-0000 20-21-410-035-0000 20-28-122-003-0000 20-27-228-020-0000 20-27-228-020-0000 20-21-306-009-0000 20-21-306-009-0000 20-21-318-038-0000 20-21-318-032-0000 20-21-318-0338-0000 20-21-314-0338-0000 20-21-314-034-0000 20-21-314-014-0000 20-21-314-014-0000 | 6915 S MAY ST 6942 S LOOMIS BLVD 7012 S LOWE AVE 6955 S MAY ST 6948 S HARWARD AVE 6735 S STEWART AVE 7404 S PARNELL AVE 6917 S ELIZABETH ST 7406 S CHAMPLAIN AVE 6831 S HALSTED ST 7145 S EGGLESTON AVE 6852 S LAFAYETTE AVE 7018 S PARNELL AVE 6950 S WALLACE ST 1005 W 69TH ST 7008 S WALLACE ST 6939 S EMERALD AVE | Owned by City | RS-3 RS-3 RS-3 RS-3 RS-3 RT-4 RT-4 RS-3 RS-3 B1-2 RT-4 RS-3 RT-4 RS-3 RS-3 RT-4 RS-3 RS-3 RS-3 RS-3 RS-3 RS-3 RS-3 RS-3 | 6 WEST ENGLEWOOD 6 WEST ENGLEWOOD 6 WEST ENGLEWOOD 6 GEATER GRAND CROSSING 6 ENGLEWOOD | Partially Verified Unverified Unverified Unverified Unverified Unverified Unverified Unverified Unverified Unverified Partially Verified Partially Verified Unverified | |
| 20-20-331-006-0000 20-20-417-005-0000 20-20-319-040-0000 20-21-323-027-0000 20-20-417-021-0000 20-21-410-35-0000 20-21-400-041-0000 20-28-122-003-0000 20-21-306-009-0000 20-21-306-009-0000 20-21-325-005-0000 20-21-325-005-0000 20-21-325-005-0000 20-21-325-005-0000 20-21-325-005-0000 20-21-324-038-0000 20-21-324-038-0000 20-21-324-038-0000 20-21-324-038-0000 20-21-324-038-0000 20-21-324-038-0000 20-21-324-038-0000 20-21-324-038-0000 20-21-324-038-0000 20-21-324-038-0000 20-21-324-038-0000 20-21-324-038-0000 | 6915 S MAY ST 6942 S LOOMIS BLVD 7012 S LOWE AVE 6955 S MAY ST 6948 S HARVARD AVE 6735 S STEWART AVE 7404 S PARNELL AVE 6917 S ELIZABETH ST 7406 S CHAMPLAIN AVE 6831 S HALSTED ST 7445 S EGGLESTON AVE 6832 S LAFAYETTE AVE 7018 S PARNELL AVE 6950 S WALLACE ST 1005 W 6971 ST 7008 S WALLACE ST 6939 S EMERALD AVE 327 W 701H PL | Owned by City | RS-3 RS-3 RS-3 RS-3 RS-3 RS-3 RS-4 RS-3 RS-3 RS-3 RT-4 RS-3 RT-4 RS-3 RT-4 RS-3 RS-3 RS-3 RS-3 RS-3 RS-3 RS-3 RS-3 | 6 WEST ENGLEWOOD 6 WEST ENGLEWOOD 6 ENGLEWOOD 6 WEST ENGLEWOOD 6 MEST ENGLEWOOD 6 GREATE GRAND CROSSING 6 ENGLEWOOD 6 GREATE GRAND CROSSING 6 ENGLEWOOD 6 GREATER GRAND CROSSING 6 ENGLEWOOD 6 GREATER GRAND CROSSING | Partially Verified Unverified Partially Verified Partially Verified Partially Verified Partially Verified | |
| 20-20-331-006-0000 20-20-417-006-0000 20-20-319-040-0000 20-21-323-027-0000 20-21-411-035-0000 20-21-410-035-0000 20-21-400-041-0000 20-23-3005-0000 20-27-228-020-0000 20-27-228-020-0000 20-21-306-009-0000 20-21-316-032-0000 20-21-316-032-0000 20-21-314-038-0000 20-21-314-038-0000 20-21-314-038-0000 20-21-314-038-0000 20-21-314-038-0000 20-21-314-014-0000 20-21-314-014-0000 20-21-314-014-0000 20-29-213-007-0000 | 6915 S MAY ST 6942 S LOOMIS BLVD 7012 S LOWE AVE 6955 S MAY ST 6948 S HARVARD AVE 6735 S STEWART AVE 7404 S PARNELL AVE 6917 S ELIZABETH ST 7406 S CHAMPLAIN AVE 6831 S HALSTED ST 7145 S EGGLESTON AVE 6832 S LAFAVETTE AVE 7018 S PARNELL AVE 6950 S WALLACE ST 1005 W 69TH ST 7008 S WALLACE ST 6939 S EMERALD AVE 327 W 70TH PL 7215 S SANGAMON ST | Owned by City | RS-3 RS-3 RS-3 RS-3 RS-3 RS-3 RS-3 RS-3 | 6 WEST ENGLEWOOD 6 WEST ENGLEWOOD 6 GEATER GRAND CROSSING 6 ENGLEWOOD 6 GREATER GRAND CROSSING 6 ENGLEWOOD 6 GREATER GRAND CROSSING 6 GREATER GRAND CROSSING 6 GREATER GRAND CROSSING 6 GREATER GRAND CROSSING 6 ENGLEWOOD | Partially Verified Unverified Unverified Unverified Unverified Unverified Unverified Unverified Unverified Unverified Partially Verified Partially Verified Unverified Partially Verified Unverified Unverified Unverified Unverified | |
| 20-20-331-006-0000 20-20-417-006-0000 20-20-319-040-0000 20-21-323-027-0000 20-20-417-021-0000 20-21-411-035-0000 20-21-410-035-0000 20-28-122-003-0000 20-28-32-005-0000 20-27-228-020-0000 20-21-306-009-0000 20-21-306-009-0000 20-21-316-032-0000 20-21-316-032-0000 20-21-316-032-0000 20-21-314-014-0000 20-21-314-014-0000 20-21-423-011-0000 20-21-423-011-0000 20-20-323-007-0000 20-20-323-007-0000 | 6915 S MAY ST 6942 S LOOMIS BLVD 7012 S LOWE AVE 6955 S MAY ST 6948 S HARVARD AVE 6735 S STEWART AVE 7404 S PARNELL AVE 6917 S ELIZABETH ST 7406 S CHAMPLAIN AVE 6831 S HALSTED ST 7145 S EGGLESTON AVE 6852 S LAFAYETTE AVE 7018 S PARNELL AVE 6950 S WALLACE ST 1005 W 697TH ST 7008 S WALLACE ST 6939 S EMERALD AVE 327 W 70TH PL 7215 S SANGAMON ST 1223 W 697TH ST | Owned by City | RS-3 RS-3 RS-3 RS-3 RS-3 RS-3 RS-3 RS-3 | 6 WEST ENGLEWOOD 6 WEST ENGLEWOOD 6 WEST ENGLEWOOD 6 GEATER GRAND CROSSING 6 ENGLEWOOD | Partially Verified Unverified Partially Verified Unverified | |
| 20-20-331-006-0000 20-20-417-005-0000 20-20-319-040-0000 20-21-323-027-0000 20-20-417-021-0000 20-21-410-35-0000 20-21-400-041-0000 20-28-122-003-0000 20-21-306-009-0000 20-21-306-009-0000 20-21-325-005-0000 20-21-325-005-0000 20-21-325-005-0000 20-21-325-005-0000 20-21-324-010-0000 20-21-324-010-0000 20-21-324-038-0000 20-21-324-038-0000 20-21-324-038-0000 20-21-324-038-0000 20-21-324-038-0000 20-21-324-038-0000 20-21-325-001-0000 20-21-32007-0000 20-22-213-007-0000 20-22-213-007-00000 20-28-200-019-0000 | 6915 S MAY ST 6942 S LOOMIS BLVD 7012 S LOWE AVE 6955 S MAY ST 6948 S HARVARD AVE 6735 S STEWART AVE 7404 S PARNELL AVE 6917 S ELIZABETH ST 7406 S CHAMPLAIN AVE 6831 S HALSTED ST 7145 S EGGLESTON AVE 6832 S LAFAYETTE AVE 7018 S PARNELL AVE 6950 S WALLACE ST 1005 W 69TH ST 7008 S WALLACE ST 1007 W 70TH PL 7215 S SANGAMON ST 1223 W 69TH ST 7158 S HARVARD AVE | Owned by City | RS-3 RS-3 RS-3 RS-3 RS-3 RS-3 RT-4 RS-3 RS-3 RT-4 RS-3 RT-4 RS-3 RS-3 RS-3 RS-3 RS-3 RS-3 RS-3 RS-3 | 6 WEST ENGLEWOOD 6 WEST ENGLEWOOD 6 ENGLEWOOD 6 WEST ENGLEWOOD 6 GEATE RGAND CROSSING 6 ENGLEWOOD 6 ENGLEWOOD 6 ENGLEWOOD 6 ENGLEWOOD 6 ENGLEWOOD 6 GREATER GRAND CROSSING 6 ENGLEWOOD 6 ENGLEWOOD 6 ENGLEWOOD 6 ENGLEWOOD 6 ENGLEWOOD 6 ENGLEWOOD 6 GREATER GRAND CROSSING 6 ENGLEWOOD 6 GREATER GRAND CROSSING 6 ENGLEWOOD 6 OREATER GRAND CROSSING 6 ENGLEWOOD 6 OREATER GRAND CROSSING 6 ENGLEWOOD 6 OREATER GRAND CROSSING 6 WEST ENGLEWOOD 6 WEST ENGLEWOOD 6 WEST ENGLEWOOD 6 OWEST ENGLEWOOD 6 OWEST ENGLEWOOD 6 OWEST ENGLEWOOD | Partially Verified Unverified Partially Verified Unverified | |
| 20-20-331-006-0000 20-20-417-006-0000 20-21-323-027-0000 20-21-323-027-0000 20-21-410-035-0000 20-21-410-035-0000 20-21-400-041-0000 20-23-3005-0000 20-27-228-020-0000 20-27-228-020-0000 20-21-306-009-0000 20-21-316-032-0000 20-21-316-032-0000 20-21-314-038-0000 20-21-314-014-0000 20-21-314-014-0000 20-21-314-014-0000 20-21-314-014-0000 20-21-314-014-0000 20-21-31-007-0000 20-20-323-001-0000 20-28-20-019-0000 20-28-20-019-0000 20-21-30-019-0000 20-21-30-019-0000 20-21-30-019-0000 20-21-30-019-0000 20-21-30-019-0000 20-21-30-019-0000 20-21-30-019-0000 20-21-30-019-0000 | 6915 S MAY ST 6942 S LOOMIS BLVD 7012 S LOWE AVE 6955 S MAY ST 6948 S HARVARD AVE 6735 S STEWART AVE 7404 S PARNELL AVE 6917 S ELIZABETH ST 7406 S CHAMPLAIN AVE 6831 S HALSTED ST 7145 S EGGLESTON AVE 6832 S LAFAVETTE AVE 7018 S PARNELL AVE 6950 S WALLACE ST 1005 W 69TH ST 7008 S WALLACE ST 6939 S EMERALD AVE 327 W 70TH PL 7215 S SANGAMON ST 1223 W 69TH ST 7158 S HARVARD AVE 6824 S PARNELL AVE | Owned by City | RS-3 RS-3 RS-3 RS-3 RS-3 RS-3 RS-3 RS-3 | 6 WEST ENGLEWOOD 6 WEST ENGLEWOOD 6 WEST ENGLEWOOD 6 GRATER GRAND CROSSING 6 ENGLEWOOD 6 GREATER GRAND CROSSING 6 ENGLEWOOD 6 GREATER GRAND CROSSING | Partially Verified Unverified Partially Verified Unverified Partially Verified Unverified | |
| 20-20-331-006-0000 20-20-417-006-0000 20-20-319-040-0000 20-21-323-027-0000 20-21-411-035-0000 20-21-411-035-0000 20-21-410-031-0000 20-28-122-003-0000 20-27-228-020-0000 20-27-228-020-0000 20-21-306-009-0000 20-21-306-009-0000 20-21-316-032-0000 20-21-325-006-0000 20-21-316-032-0000 20-21-314-014-0000 20-21-324-038-0000 20-21-324-038-0000 20-21-324-038-0000 20-21-323-001-0000 20-22-33-001-0000 20-28-200-019-0000 20-28-200-019-0000 20-28-200-019-0000 20-29-215-042-0000 | 6915 S MAY ST 6942 S LOOMIS BLVD 7012 S LOWE AVE 6955 S MAY ST 6948 S HARVARD AVE 6735 S STEWART AVE 7404 S PARNELL AVE 6917 S ELIZABETH ST 7406 S CHAMPLAIN AVE 6831 S HALISTED ST 7145 S EGGIESTON AVE 6832 S LAFAYETTE AVE 7018 S PARNELL AVE 6950 S WALLACE ST 1005 W 69TH ST 7008 S WALLACE ST 6939 S EMERALD AVE 327 W 70TH PL 7215 S SANGAMON ST 1223 W 69TH ST 7158 S HARVARD AVE 6824 S PARNELL AVE 7250 S HALISTED ST | Owned by City | RS-3 RS-3 RS-3 RS-3 RS-3 RS-3 RS-3 RS-3 | 6 WEST ENGLEWOOD 6 WEST ENGLEWOOD 6 WEST ENGLEWOOD 6 GENGLEWOOD 6 GENGLEWOOD 6 GENGLEWOOD 6 ENGLEWOOD 6 GENGLEWOOD 6 GENGLEWOOD 6 OF ENGLEWOOD 6 OF ENGLEWOOD 6 OF ENGLEWOOD 6 OF ENGLEWOOD 6 ENGLEWOOD 6 ENGLEWOOD 6 ENGLEWOOD 6 ENGLEWOOD 6 GENGLEWOOD 6 GENGLEWOOD 6 GENGLEWOOD 6 GENGLEWOOD 6 ENGLEWOOD 6 ENGLEWOOD 6 ENGLEWOOD | Partially Verified Unverified | |
| 20-20-331-006-0000 20-20-417-005-0000 20-20-319-040-0000 20-21-323-027-0000 20-20-417-021-0000 20-21-410-35-0000 20-21-400-041-0000 20-28-122-003-0000 20-21-306-009-0000 20-21-306-009-0000 20-21-325-005-0000 20-21-325-005-0000 20-21-325-005-0000 20-21-325-005-0000 20-21-325-005-0000 20-21-325-005-0000 20-21-325-005-0000 20-21-324-010-0000 20-21-324-010-0000 20-21-324-010-0000 20-21-325-005-0000 20-21-309-010-0000 20-21-309-010-0000 20-21-309-010-0000 20-21-309-010-0000 20-22-115-042-0000 20-22-115-042-0000 20-22-115-042-0000 | 6915 S MAY ST 6942 S LOOMIS BLVD 7012 S LOWE AVE 6955 S MAY ST 6948 S HARVARD AVE 6735 S STEWART AVE 7404 S PARNELL AVE 6917 S ELIZABETH ST 7406 S CHAMPLAIN AVE 6831 S HALSTED ST 7145 S EGGLESTON AVE 6832 S LAFAYETTE AVE 7018 S PARNELL AVE 6950 S WALLACE ST 1005 W 697H ST 7008 S WALLACE ST 1005 W 697H ST 7008 S WALLACE ST 1023 W 907H ST 7158 S HARVARD AVE 6824 S PARNELL AVE 6824 S PARNELL AVE 7518 S HARVARD AVE 6824 S PARNELL AVE 7525 S HARVARD AVE 6824 S PARNELL AVE 7525 S HALSTED ST 7129 S EGGLESTON AVE | Owned by City | RS-3 RS-3 RS-3 RS-3 RS-3 RS-3 RS-3 RS-3 | 6 WEST ENGLEWOOD 6 WEST ENGLEWOOD 6 GREATE GRAND CROSSING 6 ENGLEWOOD 6 GREATE GRAND CROSSING 6 ENGLEWOOD 6 GREATER GRAND CROSSING 6 ENGLEWOOD 6 ENGLEWOOD 6 ENGLEWOOD 6 ENGLEWOOD 6 ENGLEWOOD | Partially Verified Unverified | |
| 20-20-331-006-0000 20-20-417-006-0000 20-20-319-040-0000 20-21-323-027-0000 20-20-417-021-0000 20-21-410-035-0000 20-21-410-035-0000 20-21-400-041-0000 20-23-3005-0000 20-27-228-020-0000 20-21-336-009-0000 20-21-408-038-0000 20-21-408-038-0000 20-21-316-032-0000 20-21-314-010-0000 20-21-314-010-0000 20-21-314-010-0000 20-21-314-010-0000 20-21-310-010-0000 20-21-310-010-0000 20-21-310-010-0000 20-21-310-010-0000 20-21-310-010-0000 20-21-310-010-0000 20-21-310-010-0000 20-21-310-010-0000 20-21-310-010-0000 20-21-310-010-0000 20-21-310-010-0000 20-21-310-010-0000 20-28-210-010-0000 20-28-107-009-0000 20-28-107-009-0000 20-28-110-012-0000 | 6915 S MAY ST 6942 S LOOMIS BLVD 7012 S LOWE AVE 6955 S MAY ST 6948 S HARVARD AVE 6735 S STEWART AVE 7404 S PARNELL AVE 6917 S ELIZABETH ST 7406 S CHAMPLAIN AVE 6831 S HALSTED ST 7145 S EGGLESTON AVE 6832 S LARAVETTE AVE 7018 S PARNELL AVE 6950 S WALLACE ST 1005 W 697H ST 7008 S WALLACE ST 6939 S EMERALD AVE 327 W 707H PL 7215 S SANGAMON ST 1223 W 697H ST 7258 S HARVARD AVE 6824 S PARNELL AVE 7250 S HALSTED ST 729 S 6GGLESTON AVE 6824 S PARNELL AVE 7250 S HALSTED ST 729 S 6GGLESTON AVE | Owned by City | RS-3 RS-3 RS-3 RS-3 RS-3 RS-3 RS-3 RS-3 | 6 WEST ENGLEWOOD 6 WEST ENGLEWOOD 6 GEATER GRAND CROSSING 6 ENGLEWOOD 6 GREATER GRAND CROSSING 6 ENGLEWOOD 6 GREATER GRAND CROSSING 6 ENGLEWOOD 6 ENGLEWOOD 6 GREATER GRAND CROSSING 6 GREATER GRAND CROSSING 6 GREATER GRAND CROSSING 6 ENGLEWOOD 6 WEST ENGLEWOOD 6 GREATER GRAND CROSSING 6 ENGLEWOOD | Partially Verified Unverified Partially Verified Unverified | |
| 20-20-331-006-0000 20-20-417-006-0000 20-20-319-040-0000 20-21-323-027-0000 20-21-411-035-0000 20-21-411-035-0000 20-21-410-031-0000 20-21-400-041-0000 20-28-122-003-0000 20-27-228-020-0000 20-27-228-020-0000 20-21-306-009-0000 20-21-306-009-0000 20-21-306-009-0000 20-21-316-032-0000 20-21-325-006-0000 20-21-325-001-0000 20-21-324-038-0000 20-21-324-038-0000 20-21-324-038-0000 20-21-324-038-0000 20-21-324-011-0000 20-22-31-007-0000 20-28-200-019-0000 20-28-107-009-0000 20-28-107-009-0000 20-28-107-009-0000 20-28-110-012-0000 20-28-110-012-0000 20-28-110-012-0000 20-28-110-012-0000 20-28-112-011-0000 | 6915 S MAY ST 6942 S LOOMIS BLVD 7012 S LOWE AVE 6955 S MAY ST 6948 S HARVARD AVE 6955 S MAY ST 6948 S HARVARD AVE 6913 S ELIZABETH ST 7404 S PARNELL AVE 6931 S ELIZABETH ST 7406 S CHAMPLAIN AVE 6831 S HALSTED ST 7455 E 6GGLESTON AVE 6832 S LAFAYETTE AVE 7018 S PARNELL AVE 6950 S WALLACE ST 1005 W 69TH ST 7008 S WALLACE ST 6939 S EMERALD AVE 327 W 70TH PL 7215 S SANGAMON ST 1223 W 69TH ST 7158 S HARVARD AVE 6824 S PARNELL AVE 7250 S HALSTED ST 7129 S EGGLESTON AVE 7244 S PARNELL AVE 7245 S UNION AVE 7444 S PARNELL AVE | Owned by City | RS-3 RS-3 RS-3 RS-3 RS-3 RS-3 RS-3 RS-3 | 6 WEST ENGLEWOOD 6 WEST ENGLEWOOD 6 WEST ENGLEWOOD 6 GENGLEWOOD 6 GENGLEWOOD 6 GENGLEWOOD 6 ENGLEWOOD | Partially Verified Unverified | |
| 20-20-331-006-0000 20-20-417-005-0000 20-20-319-040-0000 20-21-323-027-0000 20-20-417-021-0000 20-21-410-35-0000 20-21-400-041-0000 20-28-122-003-0000 20-21-306-009-0000 20-21-306-009-0000 20-21-306-009-0000 20-21-325-005-0000 20-21-326-009-0000 20-21-326-009-0000 20-21-326-009-0000 20-21-326-009-0000 20-21-326-009-0000 20-21-326-009-0000 20-21-326-009-0000 20-21-326-009-0000 20-21-326-009-0000 20-21-326-009-0000 20-21-309-010-0000 20-28-200-019-0000 20-28-10-010-0000 20-28-110-012-0000 20-28-110-012-0000 20-28-110-012-0000 20-28-110-012-0000 20-28-110-012-0000 20-28-110-012-0000 20-28-110-012-0000 20-38-110-012-0000 20-38-110-013-0000 | 6915 S MAY ST 6942 S LOOMIS BLVD 7012 S LOWE AVE 6955 S MAY ST 6948 S HARVARD AVE 6735 S STEWART AVE 7404 S PARNELL AVE 6917 S ELIZABETH ST 7406 S CHAMPLAIN AVE 6831 S HALSTED ST 7145 S EGGLESTON AVE 6832 S LAFAYETTE AVE 7018 S PARNELL AVE 6950 S WALLACE ST 1005 W 6971 ST 7008 S WALLACE ST 6939 S EMERALD AVE 327 W 70TH PL 7215 S SANGAMON ST 1223 W 6971 ST 7158 S HARVARD AVE 6824 S PARNELL AVE 7225 S HALSTED ST 7129 S EGGLESTON AVE 7235 S UNION AVE 7235 S UNION AVE 7234 S PARNELL AVE 7235 S S UNION AVE 7244 S PARRELL AVE 7235 S S UNION AVE 7244 S PARRELL AVE 7292 S STATE ST | Owned by City | RS-3 RS-3 RS-3 RS-3 RS-3 RS-3 RS-3 RS-3 | 6 WEST ENGLEWOOD 6 WEST ENGLEWOOD 6 GREATE GRAND CROSSING 6 ENGLEWOOD 6 GREATER GRAND CROSSING 6 ENGLEWOOD | Partially Verified Unverified | |
| 20-20-331-006-0000 20-20-417-006-0000 20-20-319-040-0000 20-21-323-027-0000 20-20-417-021-0000 20-21-410-035-0000 20-21-410-035-0000 20-21-400-041-0000 20-23-3005-0000 20-27-228-020-0000 20-21-306-009-0000 20-21-306-009-0000 20-21-408-038-0000 20-21-316-032-0000 20-21-314-010-0000 20-21-314-010-0000 20-21-314-010-0000 20-21-314-010-0000 20-21-314-010-0000 20-21-314-010-0000 20-21-314-010-0000 20-21-314-010-0000 20-28-200-019-0000 20-28-200-019-0000 20-28-215-042-0000 20-28-112-013-0000 20-28-112-013-0000 20-28-112-013-0000 20-28-112-013-0000 20-28-112-013-0000 20-28-110-012-0000 20-28-110-012-0000 20-28-110-012-0000 20-28-110-012-0000 20-28-110-012-0000 20-28-110-012-0000 20-28-110-012-0000 20-28-110-012-0000 20-28-110-012-0000 20-28-110-012-0000 20-28-110-012-0000 20-28-110-012-0000 20-28-110-012-0000 20-28-110-012-0000 20-28-110-012-0000 20-28-110-012-0000 20-28-110-012-0000 | 6915 S MAY ST 6942 S LOOMIS BLVD 7012 S LOWE AVE 6955 S MAY ST 6948 S HARVARD AVE 6735 S STEWART AVE 7404 S PARNELL AVE 6917 S ELIZABETH ST 7406 S CHAMPLAIN AVE 6831 S HALSTED ST 7145 S EGGLESTON AVE 6832 S LARAVETTE AVE 7018 S PARNELL AVE 6950 S WALLACE ST 1005 W 69TH ST 7008 S WALLACE ST 6939 S EMERALD AVE 327 W 70TH PL 7215 S SANGAMON ST 1223 W 69TH ST 7128 S HARVARD AVE 6824 S PARNELL AVE 7250 S HALSTED ST 729 S 6GLESTON AVE 6824 S PARNELL AVE 7250 S HALSTED ST 7293 S STATE ST 72406 S HALSTED ST 7206 S HALSTED ST 7206 S HALSTED ST | Owned by City | RS-3 RS-3 RS-3 RS-3 RS-3 RS-3 RS-3 RS-3 | 6 WEST ENGLEWOOD 6 WEST ENGLEWOOD 6 GEATER GRAND CROSSING 6 ENGLEWOOD 6 GREATER GRAND CROSSING 6 ENGLEWOOD 6 GREATER GRAND CROSSING 6 ENGLEWOOD 6 GREATER GRAND CROSSING 6 ENGLEWOOD 6 WEST ENGLEWOOD 6 CHATHAM 6 ENGLEWOOD | Partially Verified Unverified Partially Verified Unverified | |
| 20-20-331-006-0000 20-20-417-005-0000 20-20-319-040-0000 20-21-323-027-0000 20-21-411-035-0000 20-21-411-035-0000 20-21-410-031-0000 20-21-400-041-0000 20-28-122-003-0000 20-27-228-020-0000 20-27-228-020-0000 20-21-306-009-0000 20-21-306-009-0000 20-21-306-009-0000 20-21-316-032-0000 20-21-325-005-0000 20-21-316-032-0000 20-21-314-014-0000 20-21-324-038-0000 20-21-324-038-0000 20-21-324-011-0000 20-21-325-001-0000 20-28-107-009-0000 20-28-107-009-0000 20-28-107-009-0000 20-28-110-012-0000 20-28-110-012-0000 20-28-110-012-0000 20-28-110-012-0000 20-28-127-009-0000 20-28-110-012-0000 20-28-127-009-0000 20-29-215-042-0000 20-28-122-013-0000 20-29-215-042-0000 20-29-215-042-0000 20-29-215-042-0000 20-29-215-042-0000 20-29-215-042-0000 20-29-215-042-0000 20-29-215-042-0000 20-29-215-042-0000 20-29-215-042-0000 | 6915 S MAY ST 6942 S LOOMIS BLVD 7012 S LOOWE AVE 6955 S MAY ST 6948 S HARVARD AVE 6955 S MAY ST 6948 S HARVARD AVE 6935 S STEWART AVE 7404 S PARNELL AVE 6931 S ELIZABETH ST 7406 S CHAMPLAIN AVE 6831 S HALSTED ST 7455 E 6GLESTON AVE 6831 S HALSTED ST 705 S WALLACE ST 1005 W 69TH ST 7008 S WALLACE ST 6939 S EMERALD AVE 327 W 70TH PL 7215 S SANGAMON ST 1223 W 69TH ST 7158 S HARVARD AVE 6824 S PARNELL AVE 7235 S HALSTED ST 7129 S EGGLESTON AVE 7235 S UNION AVE 7244 S PARNELL AVE 7235 S STATE ST 7206 S HALSTED ST 71027 S CARPENTER ST | Owned by City | RS-3 RS-3 RS-3 RS-3 RS-3 RS-3 RS-3 RS-3 | 6 WEST ENGLEWOOD 6 WEST ENGLEWOOD 6 GEATER GRAND CROSSING 6 ENGLEWOOD 6 GREATER GRAND CROSSING 6 ENGLEWOOD 6 GREATER GRAND CROSSING 6 ENGLEWOOD 6 GREATER GRAND CROSSING 6 ENGLEWOOD 6 ENGLEWOOD 6 ENGLEWOOD 6 ENGLEWOOD 6 GREATER GRAND CROSSING 6 ENGLEWOOD | Partially Verified Unverified | |
| 20-20-331-006-0000 20-20-417-006-0000 20-20-319-040-0000 20-21-323-027-0000 20-21-410-35-0000 20-21-410-35-0000 20-21-400-041-0000 20-23-3005-0000 20-27-228-020-0000 20-27-228-020-0000 20-21-336-009-0000 20-21-316-032-0000 20-21-316-032-0000 20-21-314-014-0000 20-21-314-014-0000 20-21-314-014-0000 20-21-314-014-0000 20-21-314-014-0000 20-21-314-014-0000 20-21-314-014-0000 20-21-309-010-0000 20-28-210-019-0000 20-28-210-019-0000 20-28-210-019-0000 20-28-210-019-0000 20-28-210-019-0000 20-28-210-019-0000 20-28-210-019-0000 20-28-210-019-0000 20-28-210-019-0000 20-28-210-019-0000 20-28-210-019-0000 20-28-210-019-0000 20-28-210-019-0000 20-28-210-019-0000 20-28-210-019-0000 20-28-210-019-0000 20-28-210-019-0000 20-28-210-019-0000 20-28-210-019-0000 20-28-210-019-0000 20-28-210-019-0000 20-29-215-027-00000 20-28-200-021-00000 20-28-200-021-00000 | 6915 S MAY ST 6942 S LOOMIS BLVD 7012 S LOWE AVE 6955 S MAY ST 6948 S HARVARD AVE 6955 S MAY ST 6948 S HARVARD AVE 6937 S ELIZABETH ST 7404 S PARNELL AVE 6917 S ELIZABETH ST 7405 C HAMPUAIN AVE 6831 S HALSTED ST 7145 S EGGLESTON AVE 6832 S LAFAYETTE AVE 7018 S PARNELL AVE 6950 S WALLACE ST 1005 W 697H ST 7008 S WALLACE ST 6939 S EMERALD AVE 327 W 70TH PL 7215 S SANGAMON ST 1223 W 697H ST 7158 S HARVARD AVE 6824 S PARNELL AVE 7250 S HALSTED ST 7129 S EGGLESTON AVE 7235 S UNION AVE 7244 S PARNELL AVE 7235 S HALSTED ST 7206 S HALSTED ST 7206 S HALSTED ST 7206 S HALSTED ST 7207 S CARPENTER ST 7206 S HALSTED ST 7207 S CARPENTER ST 7208 S HARVARD AVE | Owned by City | RS-3 RS-3 RS-3 RS-3 RS-3 RS-3 RS-3 RS-3 | 6 WEST ENGLEWOOD 6 WEST ENGLEWOOD 6 GREATER GRAND CROSSING 6 ENGLEWOOD 6 GREATER GRAND CROSSING 6 ENGLEWOOD 6 GREATER GRAND CROSSING 6 ENGLEWOOD | Partially Verified Unverified Partially Verified Unverified | |

| 20-28-226-015-0000 | 7400 S WENTWORTH AVE | Owned by City - | RS-3 | 6 GREATER GRAND CROSSING | Partially Verified | - |
|------------------------------------------|----------------------------------------|---------------------------------|--------------|---------------------------------------------|--------------------------|--------------|
| 20-20-411-034-0000 | 6832 S MORGAN ST | Owned by City - | RS-3 | 6 ENGLEWOOD | Unverified | |
| 20-29-215-039-0000 | 7244 S HALSTED ST | Owned by City - | B1-2 | 6 ENGLEWOOD | Unverified | |
| 20-28-210-024-0000 21-31-224-023-0000 | 7236 S YALE AVE 8106 S BRANDON AVE | Owned by City - | RT-4 RS-3 | 6 GREATER GRAND CROSSING 7 SOUTH CHICAGO | Unverified Unverified | - |
| | | Owned by City - | RS-3 | | | - |
| 21-31-225-007-0000 20-25-104-002-0000 | 2807 E 82ND ST 7128 S RIDGELAND AVE | Owned by City - Owned by City - | RT-4 | 7 SOUTH CHICAGO 7 SOUTH SHORE | Unverified Unverified | |
| 20-25-129-010-0000 | 7347 S BENNETT AVE | Owned by City - | RS-3 | 7 SOUTH SHORE | Unverified | |
| 21-30-403-009-0000 | 2827 E 77TH PL | Owned by City - | RT-4 | 7 SOUTH SHORE | Unverified | |
| 21-30-403-009-0000 | 7935 S MANISTEE AVE | | RT-4 | 7 SOUTH CHICAGO | Verified | 4/15/2017 - |
| 21-30-306-005-0000 | 2715 E 75TH PL | Owned by City - Owned by City - | RT-4 | 7 SOUTH CHICAGO 7 SOUTH SHORE | Partially Verified | 4/13/2017 - |
| 21-30-304-031-0000 | 2605 E 75TH ST | Owned by City - | B3-2 | 7 SOUTH SHORE | Verified | 2/3/2016 - |
| 21-30-311-006-0000 | 7611 S COLFAX AVE | Owned by City - | RT-4 | 7 SOUTH SHORE | Verified | 3/22/2000 - |
| 26-06-102-034-0000 | 8777 S SOUTH CHICAGO AVE | Owned by City - | RS-3 | 7 SOUTH CHICAGO | Verified | 9/17/2002 - |
| 21-31-230-026-0000 | 8208 S HOUSTON AVE | Owned by City - | RS-3 | 7 SOUTH CHICAGO | Unverified | 5/17/2002 - |
| 21-30-117-017-0000 | 2474 E 75TH ST | Owned by City - | B3-2 | 7 SOUTH SHORE | Unverified | |
| 21-31-225-027-0000 | 8239 S BURNHAM AVE | Owned by City - | M1-2 | 7 SOUTH CHICAGO | Unverified | |
| 21-30-407-035-0000 | 2828 E 79TH ST | Owned by City - | B3-2 | 7 SOUTH SHORE | Unverified | |
| 21-30-418-010-0000 | 7870 S SOUTH SHORE DR | Owned by City - | B3-3 | 7 SOUTH CHICAGO | Unverified | |
| 21-30-115-016-0000 | 7414 S PHILLIPS AVE | Owned by City - | RT-4 | 7 SOUTH SHORE | Unverified | |
| 21-31-328-043-0000 | 2618 E 87TH ST | Owned by City - | B3-1 | 7 SOUTH CHICAGO | Unverified | |
| 20-25-218-001-0000 | 7301 S LUELLA AVE | Owned by City - | B1-1 | 7 SOUTH SHORE | Unverified | |
| 21-31-404-002-0000 | 3003 E 83RD ST | Owned by City - | B3-2 | 7 SOUTH CHICAGO | Unverified | |
| 21-32-102-022-0000 | 8256 S BUFFALO AVE | Owned by City - | RS-3 | 7 SOUTH CHICAGO | Unverified | |
| 20-25-404-022-0000 | 7520 S LUELLA AVE | Owned by City - | RS-2 | 7 SOUTH SHORE | Verified | 5/19/1994 - |
| 21-30-200-003-0000 | 2665 E 75TH ST | Owned by City - | PD 571 | 7 SOUTH SHORE | Unverified | 5,15,1554 |
| 21-30-303-009-0000 | 7512 S COLFAX AVE | Owned by City - | B3-2 | 7 SOUTH SHORE | Unverified | |
| 21-31-209-028-0000 | 8016 S ESCANABA AVE | Owned by City - | RS-3 | 7 SOUTH CHICAGO | Unverified | |
| 21-31-211-023-0000 | 3025 E 80TH ST | Owned by City - | RS-3 | 7 SOUTH CHICAGO | Unverified | |
| 21-31-321-043-0000 | 8521 S SAGINAW AVE | Owned by City - | RS-3 | 7 SOUTH CHICAGO | Unverified | |
| 20-25-102-001-0000 | 1701 E 71ST ST | Owned by City - | B3-2 | 7 SOUTH SHORE | Unverified | |
| 21-31-106-042-0000 | 2721 E 79TH ST | Owned by City - | B3-2 | 7 SOUTH CHICAGO | Unverified | |
| 21-30-110-013-0000 | 7345 S PHILLIPS AVE | Owned by City - | RT-4 | 7 SOUTH SHORE | Unverified | |
| 21-30-115-018-0000 | 7416 S PHILLIPS AVE | Owned by City - | RT-4 | 7 SOUTH SHORE | Unverified | |
| 21-31-327-027-0000 | 8614 S COLFAX AVE | | RS-3 | 7 SOUTH CHICAGO | Unverified | |
| 21-32-101-016-0000 | 8240 S BURLEY AVE | Owned by City - Owned by City - | RS-3 | 7 SOUTH CHICAGO | Unverified | |
| | | Owned by City - | RS-3 | | Unverified | - |
| 21-32-102-001-0000 21-32-102-012-0000 | 8233 S BURLEY AVE | | B3-1 | 7 SOUTH CHICAGO | | - |
| | 8259 S BURLEY AVE 8641 S YATES BLVD | Owned by City - | | 7 SOUTH CHICAGO | Unverified | - |
| 21-31-324-016-0000 | | Owned by City Y | | 7 SOUTH CHICAGO | Unverified | 2/2/2012 |
| 21-31-314-020-0000 | 8404 S MANISTEE AVE | Owned by City - | RS-3 | 7 SOUTH CHICAGO | Verified | 2/2/2012 - |
| 21-31-107-001-0000 | 2733 E 79TH ST | Owned by City - | B3-2 | 7 SOUTH CHICAGO | Verified | 6/6/2001 - |
| 21-30-312-046-0000 | 7627 S SAGINAW AVE | Owned by City - | RT-4 | 7 SOUTH SHORE | Verified | 7/30/1992 - |
| 21-31-202-046-0000 | 7926 S EXCHANGE AVE | Owned by City - | C1-2 | 7 SOUTH CHICAGO | Unverified | |
| 21-31-204-011-0000 | 3027 E 79TH ST | Owned by City - | RT-4 | 7 SOUTH CHICAGO | Unverified | |
| 21-31-211-022-0000 | 3023 E 80TH ST | Owned by City - | RS-3 | 7 SOUTH CHICAGO | Unverified | - |
| 21-31-220-013-0000 | 2959 E 81ST PL | Owned by City - | RS-3 | 7 SOUTH CHICAGO | Unverified | - |
| 21-31-225-023-0000 | 8222 S MUSKEGON AVE | Owned by City - | RS-3 | 7 SOUTH CHICAGO | Unverified | - |
| 21-30-400-013-0000 | 7747 S BURNHAM AVE | Owned by City - | RT-4 | 7 SOUTH SHORE | Unverified | - |
| 21-32-103-012-0000 | 8238 S MACKINAW AVE | Owned by City - | RS-3 | 7 SOUTH CHICAGO | Unverified | - |
| 21-31-409-027-0000 | 8420 S MUSKEGON AVE | Owned by City - | RS-3 | 7 SOUTH CHICAGO | Unverified | - |
| 20-25-112-005-0000 | 7231 S STONY ISLAND AVE | Owned by City - | C2-2 | 7 SOUTH SHORE | Verified | 7/28/1993 - |
| 21-30-303-005-0000 | 7515 S KINGSTON AVE | Owned by City - | RT-4 | 7 SOUTH SHORE | Unverified | |
| 21-31-200-016-0000 | 7945 S BURNHAM AVE | Owned by City - | RT-4 | 7 SOUTH CHICAGO | Unverified | |
| 21-30-306-006-0000 | 2719 E 75TH PL | Owned by City - | RT-4 | 7 SOUTH SHORE | Unverified | - |
| 21-30-306-016-0000 | 2716 E 76TH ST | Owned by City - | RT-4 | 7 SOUTH SHORE | Unverified | - |
| 20-25-102-018-0000 | 7124 S RIDGELAND AVE | Owned by City - | RT-4 | 7 SOUTH SHORE | Unverified | - |
| 21-30-316-010-0000 | 2733 E 76TH ST | Owned by City - | RS-2 | 7 SOUTH SHORE | Unverified | - |
| 21-32-103-006-0000 | 8247 S BUFFALO AVE | Owned by City - | RS-3 | 7 SOUTH CHICAGO | Unverified | - |
| 21-31-324-017-0000 | 8643 S YATES BLVD | Owned by City Y | RS-3 | 7 SOUTH CHICAGO | Unverified | - |
| 21-30-303-003-0000 | 2547 E 75TH ST | Owned by City - | B3-2 | 7 SOUTH SHORE | Verified | 8/16/1994 - |
| 20-36-408-012-0000 | 8433 S SOUTH CHICAGO AVE | Owned by City - | M1-2 | 7 SOUTH CHICAGO | Verified | 12/8/1999 - |
| 21-30-122-015-0000 | 2700 E 75TH ST | Owned by City - | B3-3 | 7 SOUTH SHORE | Unverified | - |
| 21-31-203-003-0000 | 7909 S EXCHANGE AVE | Owned by City - | C1-2 | 7 SOUTH CHICAGO | Unverified | - |
| 21-30-407-034-0000 | 2826 E 79TH ST | Owned by City - | B3-2 | 7 SOUTH SHORE | Unverified | - |
| 25-01-433-005-0000 | 2202 E 95TH ST | Owned by City - | RM-6 | 7 SOUTH DEERING | Unverified | - |
| 21-32-102-002-0000 | 8235 S BURLEY AVE | Owned by City - | RS-3 | 7 SOUTH CHICAGO | Unverified | - |
| 20-26-223-023-0000 | 1530 E 74TH ST | Owned by City - | RS-3 | 7 SOUTH SHORE | Partially Verified | 11/14/1989 - |
| 20-25-406-042-0000 | 2301 E 75TH ST | Owned by City - | B3-2 | 7 SOUTH SHORE | Verified | 2/10/2000 - |
| 20-36-408-013-0000 | 8435 S SOUTH CHICAGO AVE | Owned by City - | M1-2 | 7 SOUTH CHICAGO | Verified | 12/8/1999 - |
| 21-31-130-014-0000 | 8230 S BURNHAM AVE | Owned by City - | M1-2 | 7 SOUTH CHICAGO | Unverified | - |
| 21-31-209-027-0000 | 8012 S ESCANABA AVE | Owned by City - | RS-3 | 7 SOUTH CHICAGO | Unverified | - |
| 21-31-217-018-0000 | 8141 S MUSKEGON AVE | Owned by City - | RS-3 | 7 SOUTH CHICAGO | Unverified | - |
| 20-26-222-001-0000 | 1501 E 73RD ST | Owned by City - | RT-4 | 7 SOUTH SHORE | Unverified | - |
| 21-30-327-024-0000 | 2524 E 79TH ST | Owned by City - | B3-2 | 7 SOUTH SHORE | Unverified | - |
| 21-30-410-025-0000 | 2906 E 78TH PL | Owned by City - | RT-4 | 7 SOUTH SHORE | Unverified | = = |
| 21-31-404-005-0000 | 3013 E 83RD ST | Owned by City - | B3-2 | 7 SOUTH CHICAGO | Unverified | - |
| 26-06-105-016-0000 | 8739 S SAGINAW AVE | Owned by City - | RS-3 | 7 SOUTH CHICAGO | Unverified | - |
| 20-36-408-014-0000 | 8437 S SOUTH CHICAGO AVE | Owned by City - | M1-2 | 7 SOUTH CHICAGO | Verified | 12/8/1999 - |
| 21-32-101-017-0000 | 8242 S BURLEY AVE | Owned by City - | RS-3 | 7 SOUTH CHICAGO | Unverified | - |
| 21-32-101-024-0000 | 8258 S BURLEY AVE | Owned by City - | B3-1 | 7 SOUTH CHICAGO | Unverified | - |
| 20-25-123-002-0000 | 7218 S STONY ISLAND AVE | Owned by City - | C2-2 | 7 SOUTH SHORE | Verified | 2/9/1903 - |
| 21-30-116-001-0000 | 2445 E 74TH ST | Owned by City - | RT-4 | 7 SOUTH SHORE | Verified | 4/18/2008 - |
| 21-30-118-003-0000 | 7419 S KINGSTON AVE | Owned by City - | RT-4 | 7 SOUTH SHORE | Unverified | - |
| 21-30-118-004-0000 | 7421 S KINGSTON AVE | Owned by City - | RT-4 | 7 SOUTH SHORE | Unverified | - |
| 21-31-207-040-0000 | 7901 S SOUTH SHORE DR | Owned by City - | B3-3 | 7 SOUTH CHICAGO | Unverified | - |
| 21-30-312-001-0000 | 7607 S SAGINAW AVE | Owned by City - | RT-4 | 7 SOUTH SHORE | Unverified | - |
| 21-31-212-018-0000 | 3007 E 80TH PL | Owned by City - | RS-3 | 7 SOUTH CHICAGO | Unverified | - |
| 20-25-102-003-0000 | 1711 E 71ST ST | Owned by City - | B3-2 | 7 SOUTH SHORE | Unverified | - |
| 20-25-112-011-0000 | 7245 S STONY ISLAND AVE | Owned by City - | C2-2 | 7 SOUTH SHORE | Unverified | - |
| 25-01-409-028-0000 | 9230 S CLYDE AVE | Owned by City - | RS-2 | 7 CALUMET HEIGHTS | Unverified | - |
| 26-06-320-038-0000 | 2727 E 93RD ST | Owned by City - | RS-3 | 7 CALUMET HEIGHTS | Unverified | - |
| 21-30-408-035-0000 | 2866 E 79TH ST | Owned by City - | B3-2 | 7 SOUTH SHORE | Unverified | - |
| 21-31-321-031-0000 | 8526 S MARQUETTE AVE | Owned by City - | RS-3 | 7 SOUTH CHICAGO | Unverified | - |
| 21-31-204-025-0000 | 3010 E 79TH PL | Owned by City - | RS-3 | 7 SOUTH CHICAGO | Unverified | - |
| 26-06-102-035-0000 | 8783 S SOUTH CHICAGO AVE | Owned by City - | RS-3 | 7 SOUTH CHICAGO | Unverified | - |
| 21-30-316-009-0000 | 2731 E 76TH ST | Owned by City - | RS-2 | 7 SOUTH SHORE | Unverified | - |
| 21-31-231-001-0000 | 8201 S HOUSTON AVE | Owned by City - | RS-3 | 7 SOUTH CHICAGO | Unverified | - |
| 21-31-211-034-0000 | 3016 E 80TH PL | Owned by City - | RS-3 | 7 SOUTH CHICAGO | Unverified | - |
| 26-06-103-019-0000 | 8744 S COLFAX AVE | Owned by City - | RS-3 | 7 SOUTH CHICAGO | Unverified | - |
| 21-31-107-008-0000 | 2759 E 79TH ST | Owned by City - | B3-2 | 7 SOUTH CHICAGO | Unverified | - |
| 26-06-105-003-0000 | 8707 S SAGINAW AVE | Owned by City - | B3-1 | 7 SOUTH CHICAGO | Unverified | - |
| 20 00 103 003 0000 | | | | | | |

| 21-31-106-010-0000 | 2723 E 79TH ST | Owned by City - | B3-2 | 7 SOUTH CHICAGO | Unverified | - |
|------------------------------------------|----------------------------------------------|------------------------------------|---------------|-------------------------------------------|----------------------------------|-------------|
| 21-31-316-029-0000 | 8542 S PHILLIPS AVE | Owned by City - | RS-3 | 7 SOUTH CHICAGO | Unverified | - |
| 21-31-322-007-0000 21-31-107-028-0000 | 8519 S MARQUETTE AVE 7928 S BURNHAM AVE | Owned by City - Owned by City - | RS-3 RT-4 | 7 SOUTH CHICAGO 7 SOUTH CHICAGO | Unverified Partially Verified | |
| 21-31-113-037-0000 | 8038 S MARQUETTE AVE | Owned by City - | RS-3 | 7 SOUTH CHICAGO | Unverified | |
| 25-12-419-034-0000 | 10030 S TORRENCE AVE | Owned by City - | C1-1 | 7 SOUTH DEERING | Unverified | - |
| 21-31-305-013-0000 | 8349 S SAGINAW AVE | Owned by City - | C1-1 | 7 SOUTH CHICAGO | Unverified | - |
| 21-31-212-014-0000 | 2957 E 80TH PL | Owned by City - | RS-3 | 7 SOUTH CHICAGO | Unverified Unverified | - |
| 21-31-106-006-0000 21-30-413-018-0000 | 2719 E 79TH ST 3025 E 78TH ST | Owned by City - Owned by City - | B3-2 POS-1 | 7 SOUTH CHICAGO 7 SOUTH SHORE | Partially Verified | |
| 21-30-121-020-0000 | 2662 E 75TH ST | Owned by City - | B3-3 | 7 SOUTH SHORE | Unverified | - |
| 21-31-106-011-0000 | 2725 E 79TH ST | Owned by City - | B3-2 | 7 SOUTH CHICAGO | Unverified | - |
| 21-30-118-008-0000 | 7408 S COLFAX AVE | Owned by City - | RT-4 | 7 SOUTH SHORE | Unverified | - |
| 21-32-102-023-0000 20-36-402-004-0000 | 8258 S BUFFALO AVE 2143 E 83RD ST | Owned by City - Owned by City - | RS-3 B1-1 | 7 SOUTH CHICAGO 7 SOUTH CHICAGO | Unverified Partially Verified | |
| 26-06-112-043-0000 | 8844 S SAGINAW AVE | Owned by City - | RT-4 | 7 SOUTH CHICAGO | Unverified | - |
| 21-30-410-008-0000 | 2925 E 78TH ST | Owned by City - | RT-4 | 7 SOUTH SHORE | Unverified | - |
| 25-12-419-058-0000 | 10018 S TORRENCE AVE | Owned by City - | C1-1 | 7 SOUTH DEERING | Unverified | - |
| 21-31-106-041-0000 | 2715 E 79TH ST | Owned by City - | B3-2 | 7 SOUTH CHICAGO | Unverified Unverified | - |
| 21-31-305-012-0000 21-31-216-042-0000 | 8347 S SAGINAW AVE 8150 S MUSKEGON AVE | Owned by City - Owned by City - | C1-1 RS-3 | 7 SOUTH CHICAGO 7 SOUTH CHICAGO | Unverified | |
| 25-12-423-007-0000 | 10119 S HOXIE AVE | Owned by City - | RS-2 | 7 SOUTH DEERING | Unverified | _ |
| 21-30-302-001-0000 | 2501 E 75TH ST | Owned by City - | B3-2 | 7 SOUTH SHORE | Unverified | - |
| 21-32-102-016-0000 | 8240 S BUFFALO AVE | Owned by City - | RS-3 | 7 SOUTH CHICAGO | Partially Verified | - |
| 21-31-225-002-0000 21-31-201-002-0000 | 2763 E 82ND ST 2853 E 79TH ST | Owned by City - | RS-3 B3-2 | 7 SOUTH CHICAGO 7 SOUTH CHICAGO | Partially Verified | - |
| 21-32-102-018-0000 | 8248 S BUFFALO AVE | Owned by City - Owned by City - | RS-3 | 7 SOUTH CHICAGO | Unverified Unverified | |
| 21-32-102-015-0000 | 8236 S BUFFALO AVE | Owned by City - | RS-3 | 7 SOUTH CHICAGO | Partially Verified | - |
| 26-06-102-033-0000 | 8767 S SOUTH CHICAGO AVE | Owned by City - | RS-3 | 7 SOUTH CHICAGO | Unverified | - |
| 21-31-220-003-0000 | 8147 S EXCHANGE AVE | Owned by City - | C1-2 | 7 SOUTH CHICAGO | Unverified | - |
| 21-31-218-010-0000 21-31-412-010-0000 | 8117 S ESCANABA AVE | Owned by City - | RS-3 | 7 SOUTH CHICAGO | Unverified | - |
| 21-31-412-010-0000 | 8438 S COMMERCIAL AVE 2711 E 79TH ST | Owned by City - Owned by City - | B3-2 B3-2 | 7 SOUTH CHICAGO 7 SOUTH CHICAGO | Unverified Unverified | |
| 20-25-412-007-0000 | 7619 S PAXTON AVE | Owned by City - | RS-2 | 7 SOUTH SHORE | Unverified | - |
| 21-31-130-023-0000 | 2758 E 83RD ST | Owned by City - | B3-2 | 7 SOUTH CHICAGO | Unverified | - |
| 21-30-306-009-0000 | 7565 S EXCHANGE AVE | Owned by City - | RT-4 | 7 SOUTH SHORE | Unverified | - |
| 21-30-402-032-0000 | 2825 E 77TH ST | Owned by City - | RT-4 | 7 SOUTH SHORE | Unverified | - |
| 21-30-412-001-0000 20-25-102-005-0000 | 2859 E 77TH ST 1715 E 71ST ST | Owned by City - Owned by City - | RT-4 B3-2 | 7 SOUTH SHORE 7 SOUTH SHORE | Unverified Unverified | |
| 21-30-415-024-0000 | 7850 S SOUTH SHORE DR | Owned by City - | RM-5 | 7 SOUTH CHICAGO | Partially Verified | - |
| 21-30-408-037-0000 | 2858 E 79TH ST | Owned by City - | B3-2 | 7 SOUTH SHORE | Unverified | - |
| 20-25-102-002-0000 | 1705 E 71ST ST | Owned by City - | B3-2 | 7 SOUTH SHORE | Unverified | - |
| 21-31-218-004-0000 | 2909 E 81ST ST | Owned by City - | RS-3 | 7 SOUTH CHICAGO | Unverified | - |
| 25-12-419-033-0000 21-31-225-009-0000 | 10028 S TORRENCE AVE 2813 E 82ND ST | Owned by City - Owned by City - | C1-1 RS-3 | 7 SOUTH DEERING 7 SOUTH CHICAGO | Unverified Unverified | - |
| 25-12-419-059-0000 | 10020 S TORRENCE AVE | Owned by City - | C1-1 | 7 SOUTH DEERING | Unverified | |
| 21-30-304-029-0000 | 7539 S COLFAX AVE | Owned by City - | RT-4 | 7 SOUTH SHORE | Unverified | - |
| 21-31-225-008-0000 | 2811 E 82ND ST | Owned by City - | RS-3 | 7 SOUTH CHICAGO | Unverified | - |
| 21-31-106-023-0000 | 7953 S MARQUETTE AVE | Owned by City - | RT-4 | 7 SOUTH CHICAGO | Unverified | - |
| 21-31-115-004-0000 25-12-419-035-0000 | 8013 S MANISTEE AVE 10032 S TORRENCE AVE | Owned by City - Owned by City - | RS-3 C1-1 | 7 SOUTH CHICAGO 7 SOUTH DEERING | Unverified Unverified | |
| 21-31-227-003-0000 | 8209 S ESCANABA AVE | Owned by City - | RS-3 | 7 SOUTH CHICAGO | Unverified | |
| 21-31-107-029-0000 | 7930 S BURNHAM AVE | Owned by City - | RT-4 | 7 SOUTH CHICAGO | Unverified | - |
| 21-31-129-042-0000 | 2718 E 83RD ST | Owned by City - | B3-2 | 7 SOUTH CHICAGO | Partially Verified | - |
| 21-31-305-014-0000 | 8353 S SAGINAW AVE | Owned by City - | C1-1 | 7 SOUTH CHICAGO | Unverified | - |
| 20-36-206-006-0000 21-30-408-038-0000 | 2325 E 79TH ST 2860 E 79TH ST | Owned by City - Owned by City - | B3-2 B3-2 | 7 SOUTH CHICAGO 7 SOUTH SHORE | Unverified Unverified | |
| 25-12-419-032-0000 | 10024 S TORRENCE AVE | Owned by City - | C1-1 | 7 SOUTH DEERING | Unverified | - |
| 21-31-227-031-0000 | 8220 S EXCHANGE AVE | Owned by City - | C1-2 | 7 SOUTH CHICAGO | Unverified | - |
| 21-30-400-020-0000 | 7714 S EXCHANGE AVE | Owned by City - | B3-2 | 7 SOUTH SHORE | Unverified | - |
| 21-30-408-034-0000 20-35-107-015-0000 | 2864 E 79TH ST 8059 S COTTAGE GROVE AVE | Owned by City - Owned by City Y | B3-2 C2-2 | 7 SOUTH SHORE 8 CHATHAM | Unverified | - |
| 20-25-133-012-0000 | 1744 E 75TH ST | Owned by City Y Owned by City - | C1-2 | 8 SOUTH SHORE | Partially Verified Unverified | |
| 20-25-403-004-0000 | 2157 E 75TH ST | Owned by City - | C1-2 | 8 SOUTH SHORE | Unverified | - |
| 20-26-127-017-0000 | 1006 E 75TH ST | Owned by City - | B3-2 | 8 GREATER GRAND CROSSING | Unverified | - |
| 20-26-229-025-0000 | 1524 E 74TH PL | Owned by City - | RS-3 | 8 SOUTH SHORE | Unverified | - |
| 20-26-316-004-0000 20-26-403-023-0000 | 7713 S DOBSON AVE 7520 S DANTE AVE | Owned by City - Owned by City - | RS-3 RS-3 | 8 GREATER GRAND CROSSING 8 SOUTH SHORE | Unverified Unverified | |
| 25-02-303-009-0000 | 9129 S ELLIS AVE | Owned by City - | RS-3 | 8 BURNSIDE | Unverified | - |
| 25-03-407-018-0000 | 704 E 92ND ST | Owned by City - | RS-3 | 8 CHATHAM | Unverified | - |
| 25-11-103-004-0000 | 1109 E 95TH ST | Owned by City - | C1-1 | 8 PULLMAN | Unverified | - |
| 25-11-300-034-0000 25-02-311-042-0000 | 915 E 99TH ST 1022 E 93RD ST | Owned by City - Owned by City - | C3-1 B3-1 | 8 PULLMAN 8 BURNSIDE | Verified Unverified | 4/27/2001 - |
| 25-01-215-024-0000 | 8803 S OGLESBY AVE | Owned by City - | RS-2 | 8 CALUMET HEIGHTS | Unverified | - |
| 25-03-203-043-0000 | 8720 S COTTAGE GROVE AVE | Owned by City - | B3-2 | 8 CHATHAM | Unverified | - |
| 25-02-300-005-0000 | 9113 S COTTAGE GROVE AVE | Owned by City Y | RT-4 | 8 CHATHAM | Partially Verified | |
| 20-26-418-043-0000 | 7746 S ANTHONY AVE | Owned by City - | C3-1 | 8 AVALON PARK | Verified | 2/14/2002 - |
| 20-25-329-034-0000 20-26-303-005-0000 | 1844 E 79TH ST 947 E 75TH ST | Owned by City - Owned by City - | B3-2 C1-2 | 8 SOUTH SHORE 8 GREATER GRAND CROSSING | Unverified Unverified | - |
| 20-26-304-005-0000 | 7519 S ELLIS AVE | Owned by City - | RS-3 | 8 GREATER GRAND CROSSING | Unverified | - |
| 20-26-304-019-0000 | 7514 S DOBSON AVE | Owned by City - | RS-3 | 8 GREATER GRAND CROSSING | Unverified | - |
| 20-26-417-034-0000 | 7752 S AVALON AVE | Owned by City - | RS-3 | 8 AVALON PARK | Unverified | - |
| 20-26-418-016-0000 | 7718 S ANTHONY AVE | Owned by City - | M1-2 | 8 AVALON PARK | Unverified | - |
| 20-26-418-017-0000 25-02-117-047-0000 | 7730 S ANTHONY AVE 9039 S GREENWOOD AVE | Owned by City - Owned by City - | M1-2 RS-3 | 8 AVALON PARK 8 BURNSIDE | Unverified Unverified | - |
| 25-02-117-047-0000 | 9657 S COTTAGE GROVE AVE | Owned by City - | M3-3 | 8 PULLMAN | Unverified | - - |
| 25-11-103-005-0000 | 1113 E 95TH ST | Owned by City - | C1-1 | 8 PULLMAN | Unverified | - |
| 25-02-400-013-0000 | 9137 S WOODLAWN AVE | Owned by City - | RS-3 | 8 BURNSIDE | Unverified | Ē |
| 25-02-414-014-0000 20-25-324-010-0000 | 9325 S AVALON AVE 7827 S STONY ISLAND AVE | Owned by City - Owned by City - | RS-3 C2-2 | 8 BURNSIDE 8 SOUTH SHORE | Unverified Unverified | ÷ . |
| 20-25-324-010-0000 | 8032 S COTTAGE GROVE AVE | Owned by City - | B3-2 | 8 CHATHAM | Unverified | |
| 20-35-118-029-0000 | 8136 S DOBSON AVE | Owned by City - | C1-2 | 8 CHATHAM | Unverified | - |
| 20-36-217-023-0000 | 8112 S CLYDE AVE | Owned by City - | RS-3 | 8 SOUTH CHICAGO | Unverified | - |
| 20-25-133-024-0000 | 1749 E 74TH ST | Owned by City - | RS-3 | 8 SOUTH SHORE | Verified | 1/22/2002 - |
| 20-26-418-042-0000 20-35-123-018-0000 | 7744 S ANTHONY AVE 8220 S ELLIS AVE | Owned by City - Owned by City - | C3-1 RT-4 | 8 AVALON PARK 8 CHATHAM | Unverified | ÷ . |
| 20-35-123-018-0000 | 8224 S ELLIS AVE | Owned by City - | RT-4 | 8 CHATHAM | Unverified Unverified | |
| 20-35-209-029-0000 | 8038 S KIMBARK AVE | Owned by City - | RS-2 | 8 AVALON PARK | Verified | 5/8/2018 - |
| 25-11-100-033-0000 | 9661 S COTTAGE GROVE AVE | Owned by City - | M3-3 | 8 PULLMAN | Unverified | - |
| 25-02-400-003-0000 | 9109 S WOODLAWN AVE | Owned by City - | RS-3 | 8 BURNSIDE | Unverified | - |
| 25-02-414-005-0000 | 1243 E 93RD ST | Owned by City - | RS-3 | 8 BURNSIDE | Unverified | - |
| | | | | | | |

| 20-25-326-035-0000 | 1712 E 79TH ST | Owned by City - | B3-2 | 8 SOUTH SHORE | Unverified | |
|------------------------------------------|----------------------------------------------|------------------------------------|----------------|-------------------------------------------|----------------------------------|-------------|
| 20-35-112-002-0000 20-26-218-010-0000 | 8007 S DOBSON AVE 7312 S KENWOOD AVE | Owned by City - | RS-3 RS-3 | 8 CHATHAM | Unverified Unverified | - |
| 20-36-315-012-0000 | 8435 S EUCLID AVE | Owned by City - Owned by City - | RS-2 | 8 SOUTH SHORE 8 AVALON PARK | Unverified | |
| 20-36-329-022-0000 | 8653 S CONSTANCE AVE | Owned by City - | B3-1 | 8 AVALON PARK | Unverified | |
| 20-36-329-024-0000 | 8659 S CONSTANCE AVE | Owned by City - | B3-1 | 8 AVALON PARK | Unverified | - |
| 20-26-323-102-0000 | 7824 S WOODLAWN AVE | Owned by City - | RT-4 | 8 AVALON PARK | Unverified | |
| 20-26-403-039-0000 | 1420 E 76TH ST | Owned by City - | RS-3 | 8 SOUTH SHORE | Unverified | |
| 20-35-123-036-0000 | 8203 S INGLESIDE AVE | Owned by City - | RT-4 | 8 CHATHAM | Unverified | |
| 25-03-223-029-0000 | 730 E 90TH ST | Owned by City - | RS-3 | 8 CHATHAM | Unverified | |
| 25-02-400-034-0000 | 9138 S AVALON AVE | Owned by City - Owned by City - | RS-3 | 8 BURNSIDE | Unverified | 6/12/1980 - |
| 25-02-411-032-0000 20-25-324-011-0000 | 9242 S HARPER AVE 7829 S STONY ISLAND AVE | Owned by City - Owned by City - | RS-2 C2-2 | 8 CALUMET HEIGHTS 8 SOUTH SHORE | Verified Unverified | 6/12/1980 - |
| 20-26-124-030-0000 | 834 E 75TH ST | Owned by City - | B3-2 | 8 GREATER GRAND CROSSING | Unverified | |
| 20-35-118-030-0000 | 8146 S DOBSON AVE | Owned by City - | C1-2 | 8 CHATHAM | Unverified | _ |
| 20-26-323-082-0000 | 7900 S WOODLAWN AVE | Owned by City - | C1-2 | 8 AVALON PARK | Unverified | |
| 20-36-420-004-0000 | 8513 S CRANDON AVE | Owned by City - | RS-3 | 8 SOUTH CHICAGO | Unverified | |
| 25-02-112-023-0000 | 816 E 91ST ST | Owned by City - | RT-4 | 8 CHATHAM | Unverified | |
| 25-11-117-023-0000 | 9821 S COTTAGE GROVE AVE | Owned by City - | B3-1 | 8 PULLMAN | Unverified | |
| 25-02-318-007-0000 | 9457 S COTTAGE GROVE AVE | Owned by City - | C1-2 | 8 BURNSIDE | Unverified | |
| 25-02-400-004-0000 | 9111 S WOODLAWN AVE | Owned by City - | RS-3 C1-2 | 8 BURNSIDE 8 GREATER GRAND CROSSING | Unverified | |
| 20-26-302-001-0000 20-25-136-085-0000 | 901 E 75TH ST 7459 S BALDWIN AVE | Owned by City - Owned by City - | RS-3 | 8 SOUTH SHORE | Unverified Unverified | |
| 25-02-417-010-0000 | 1537 E 93RD ST | Owned by City - | RS-3 | 8 CALUMET HEIGHTS | Verified | 3/21/2006 - |
| 20-26-418-018-0000 | 7732 S ANTHONY AVE | Owned by City - | M1-2 | 8 AVALON PARK | Unverified | |
| 20-35-219-026-0000 | 8120 S DORCHESTER AVE | Owned by City - | RS-2 | 8 AVALON PARK | Unverified | |
| 25-03-223-028-0000 | 728 E 90TH ST | Owned by City - | RS-3 | 8 CHATHAM | Unverified | |
| 25-11-103-003-0000 | 1107 E 95TH ST | Owned by City - | C1-1 | 8 PULLMAN | Unverified | |
| 25-02-312-042-0000 | 1058 E 93RD ST | Owned by City - | B3-1 | 8 BURNSIDE | Unverified | |
| 25-02-400-005-0000 | 9113 S WOODLAWN AVE | Owned by City - | RS-3 | 8 BURNSIDE | Unverified | |
| 25-01-215-023-0000 | 8801 S OGLESBY AVE | Owned by City - | RS-2 RS-2 | 8 CALUMET HEIGHTS 8 CALUMET HEIGHTS | Unverified Unverified | |
| 25-01-215-025-0000 20-25-133-013-0000 | 8807 S OGLESBY AVE 1744 E 75TH ST | Owned by City - Owned by City - | C1-2 | 8 SOUTH SHORE | Unverified | |
| 20-25-326-034-0000 | 1710 E 79TH ST | Owned by City - | B3-2 | 8 SOUTH SHORE | Unverified | _ |
| 20-25-324-016-0000 | 7841 S STONY ISLAND AVE | Owned by City - | C2-2 | 8 SOUTH SHORE | Unverified | |
| 20-25-329-032-0000 | 1840 E 79TH ST | Owned by City - | B3-2 | 8 SOUTH SHORE | Unverified | |
| 20-35-104-008-0000 | 7931 S ELLIS AVE | Owned by City - | RS-3 | 8 CHATHAM | Unverified | |
| 20-36-329-021-0000 | 8651 S CONSTANCE AVE | Owned by City - | B3-1 | 8 AVALON PARK | Unverified | |
| 20-36-329-023-0000 | 8655 S CONSTANCE AVE | Owned by City - | B3-1 | 8 AVALON PARK | Unverified | |
| 20-26-304-034-0000 | 1026 E 76TH ST | Owned by City - | RS-3 | 8 GREATER GRAND CROSSING | Unverified | - |
| 20-26-115-001-0000 20-26-403-025-0000 | 7309 S COTTAGE GROVE AVE 7528 S DANTE AVE | Owned by City - | C1-2 RS-3 | 8 GREATER GRAND CROSSING 8 SOUTH SHORE | Unverified Unverified | - |
| 25-02-400-027-0000 | 9114 S AVALON AVE | Owned by City - Owned by City - | RS-3 | 8 BURNSIDE | Unverified | |
| 25-02-406-005-0000 | 9211 S WOODLAWN AVE | Owned by City - | RS-3 | 8 BURNSIDE | Unverified | - |
| 25-02-412-045-0000 | 9249 S HARPER AVE | Owned by City - | B3-2 | 8 CALUMET HEIGHTS | Unverified | |
| 25-02-415-038-0000 | 9352 S KENWOOD AVE | Owned by City - | RS-3 | 8 BURNSIDE | Unverified | |
| 20-23-420-020-0000 | 1317 E 71ST ST | Owned by City - | RS-3 | 8 SOUTH SHORE | Verified | 7/17/1975 - |
| 20-25-324-015-0000 | 7839 S STONY ISLAND AVE | Owned by City - | C2-2 | 8 SOUTH SHORE | Unverified | |
| 20-26-115-008-0000 | 7357 S COTTAGE GROVE AVE | Owned by City - | B3-2 | 8 GREATER GRAND CROSSING | Unverified | - |
| 20-26-418-019-0000 25-11-100-034-0000 | 7734 S ANTHONY AVE | Owned by City - Owned by City - | M1-2 M3-3 | 8 AVALON PARK | Unverified Unverified | - |
| 25-11-103-002-0000 | 9661 S COTTAGE GROVE AVE 1105 E 95TH ST | Owned by City - | C1-1 | 8 PULLMAN 8 PULLMAN | Unverified | |
| 25-02-400-028-0000 | 9116 S AVALON AVE | Owned by City - | RS-3 | 8 BURNSIDE | Unverified | _ |
| 25-02-417-019-0000 | 9334 S HARPER AVE | Owned by City - | RS-3 | 8 CALUMET HEIGHTS | Unverified | _ |
| 20-26-304-030-0000 | 7546 S DOBSON AVE | Owned by City - | RS-3 | 8 GREATER GRAND CROSSING | Partially Verified | |
| 20-35-208-026-0000 | 8028 S AVALON AVE | Owned by City - | RS-2 | 8 AVALON PARK | Unverified | |
| 20-25-402-021-0000 | 7500 S MERRILL AVE | Owned by City - | B3-2 | 8 SOUTH SHORE | Unverified | |
| 20-26-124-033-0000 | 848 E 75TH ST | Owned by City - | B3-2 | 8 GREATER GRAND CROSSING | Partially Verified | |
| 20-26-321-021-0000 | 7932 S DOBSON AVE | Owned by City - | RS-3 | 8 CHATHAM | Unverified | - |
| 20-26-213-021-0000 25-02-406-025-0000 | 1316 E 73RD ST 9224 S AVALON AVE | Owned by City - Owned by City - | RS-3 RS-3 | 8 SOUTH SHORE 8 BURNSIDE | Partially Verified Unverified | |
| 20-35-117-026-0000 | 8156 S ELLIS AVE | Owned by City - | RT-4 | 8 CHATHAM | Unverified | |
| 20-36-103-006-0000 | 1839 E 79TH ST | Owned by City - | B3-2 | 8 SOUTH CHICAGO | Partially Verified | |
| 20-25-327-033-0000 | 1740 E 79TH ST | Owned by City - | B3-2 | 8 SOUTH SHORE | Unverified | |
| 20-35-117-025-0000 | 8154 S ELLIS AVE | Owned by City - | RT-4 | 8 CHATHAM | Unverified | |
| 25-02-417-013-0000 | 9316 S HARPER AVE | Owned by City - | RS-3 | 8 CALUMET HEIGHTS | Unverified | |
| 20-26-309-007-0000 | 7625 S MARYLAND AVE | Owned by City - | RS-3 | 8 GREATER GRAND CROSSING | Partially Verified | |
| 20-35-124-037-0000 25-02-400-014-0000 | 1109 E 82ND ST 9141 S WOODLAWN AVE | Owned by City - | B3-1 | 8 AVALON PARK | Unverified | - |
| 20-25-327-034-0000 | 1744 E 79TH ST | Owned by City - Owned by City - | RS-3 B3-2 | 8 BURNSIDE 8 SOUTH SHORE | Partially Verified Unverified | - |
| 20-25-327-032-0000 | 1738 E 79TH ST | Owned by City - | B3-2 | 8 SOUTH SHORE | Unverified | _ |
| 25-02-417-015-0000 | 9322 S HARPER AVE | Owned by City - | RS-3 | 8 CALUMET HEIGHTS | Unverified | - |
| 20-26-221-006-0000 | 7317 S DANTE AVE | Owned by City - | RS-3 | 8 SOUTH SHORE | Unverified | - |
| 20-25-327-036-0000 | 1748 E 79TH ST | Owned by City - | B3-2 | 8 SOUTH SHORE | Unverified | - |
| 25-01-205-010-0000 | 8700 S CRANDON AVE | Owned by City - | B3-2 | 8 CALUMET HEIGHTS | Unverified | - |
| 20-25-403-035-0000 | 2151 E 75TH ST | Owned by City - | C1-2 | 8 SOUTH SHORE | Unverified | - |
| 20-26-312-009-0000 | 7725 S MARYLAND AVE 9003 S DAUPHIN AVE | Owned by City - | RS-3 RT-4 | 8 GREATER GRAND CROSSING 8 BURNSIDE | Partially Verified Unverified | - |
| 25-02-113-002-0000 20-26-308-026-0000 | 7618 S MARYLAND AVE | Owned by City - Owned by City - | RS-3 | 8 GREATER GRAND CROSSING | Unverified | |
| 20-25-402-022-0000 | 7502 S MERRILL AVE | Owned by City - | B3-2 | 8 SOUTH SHORE | Unverified | - |
| 25-03-227-018-0000 | 706 E 90TH PL | Owned by City - | RS-2 | 8 CHATHAM | Unverified | |
| 20-26-425-005-0000 | 7813 S AVALON AVE | Owned by City - | RS-3 | 8 AVALON PARK | Unverified | |
| 20-26-304-004-0000 | 7515 S ELLIS AVE | Owned by City - | RS-3 | 8 GREATER GRAND CROSSING | Unverified | |
| 20-35-109-023-0000 | 8030 S INGLESIDE AVE | Owned by City - | RS-3 | 8 CHATHAM | Unverified | - |
| 25-01-324-024-0000 25-03-407-012-0000 | 1814 E 95TH ST 729 E 91ST PL | Owned by City - Owned by City - | PD 484 RS-3 | 8 SOUTH DEERING 8 CHATHAM | Unverified Unverified | - |
| 25-03-407-012-0000 25-02-108-006-0000 | 729 E 9151 PL 8939 S DAUPHIN AVE | Owned by City - Owned by City - | RS-3 RT-4 | 8 BURNSIDE | Partially Verified | |
| 20-26-417-024-0000 | 7742 S AVALON AVE | Owned by City - | RS-3 | 8 AVALON PARK | Unverified | - |
| 20-26-124-032-0000 | 844 E 75TH ST | Owned by City - | B3-2 | 8 GREATER GRAND CROSSING | Partially Verified | |
| 25-03-219-031-0000 | 742 E 89TH PL | Owned by City - | B3-2 | 8 CHATHAM | Unverified | - |
| 20-35-118-039-0000 | 8153 S ELLIS AVE | Owned by City - | RT-4 | 8 CHATHAM | Unverified | - |
| 25-02-312-037-0000 | 1042 E 93RD ST | Owned by City - | B3-1 | 8 BURNSIDE | Unverified | - |
| 25-11-100-039-0000 | 9649 S COTTAGE GROVE AVE | Owned by City - | M3-3 RS-3 | 8 PULLMAN | Unverified | - |
| 25-03-227-014-0000 20-26-124-031-0000 | 741 E 90TH ST 840 E 75TH ST | Owned by City - Owned by City - | RS-3 B3-2 | 8 CHATHAM 8 GREATER GRAND CROSSING | Unverified Partially Verified | - - |
| 25-02-315-012-0000 | 9339 S COTTAGE GROVE AVE | Owned by City - | C1-2 | 8 CHATHAM | Partially Verified | |
| 20-26-308-025-0000 | 7616 S MARYLAND AVE | Owned by City - | RS-3 | 8 GREATER GRAND CROSSING | Unverified | - |
| 20-26-403-042-0000 | 7510 S DANTE AVE | Owned by City - | B3-2 | 8 SOUTH SHORE | Partially Verified | |
| 20-35-223-038-0000 | | | C2 2 | 8 AVALON PARK | Universitied | |
| | 8150 S STONY ISLAND AVE | Owned by City - | C2-2 | | Unverified | - |
| 20-26-403-017-0000 | 7535 S DORCHESTER AVE | Owned by City - | RS-3 | 8 SOUTH SHORE | Partially Verified | - - |
| 20-26-403-017-0000 25-03-226-006-0000 | | | | | | - - - |

| 20-26-220-023-0000 25-02-406-042-0000 25-11-100-027-0000 | | | | | | |
|------------------------------------------------------------------------------------------------------------------------------------------------------------------------------------------------------------------------------------------------------------------------------------------------------------------------------------------------------------------------------------------------------------------------------------------------------------------------------------------------------------------------------------------------------------------------------------------------------------------------------------------------------------------------------------------------------------------------------------------------------------------------------------------------------------------------------------------------------------------------------------------------------------------------------------------------------|-----------------------------------------------------------------------------------------------------------------------------------------------------------------------------------------------------------------------------------------------------------------------------------------------------------------------------------------------------------------------------------------------------------------------------------------------------------------------------------------------------------------------------------------------------------------------------------------------------------------------------------------------------------------------------------------------------------------------------------------------------------------------------------------------------------------------------------------------------------------------------------------------------------------------|---------------------------------------------------------------------------------------------------------------------------------------------------------------------------------------------------------------------------------------------------------------------------------------------------------------------------------------------------------------------------------------------------------------------------------------------------------------------------------------------------------------------------------------------------------------------------------------------------------------------------------------------------------------------------------------------------------------------------------------------------------------------------------------------------------------------------------------------------------------------------------------------------------------------------------------------------------------------------------------------------------------------------------------------------------------------------------------------------------------------------------------------------------------------------------------------|------------------------------------------------------------------------------------------------------------------------------------------------------------------------------|--------------------------------------------------------------------------------------------------------------------------------------------------------------------------------------------------------------------------------------------------------------------------------------------------------------------------------------------------------------------------------------------------------------------------------------------------------------------------------------------------------------------------------------------------------------------------------------------------------------------------------------------------------------------------------------------------------------------------------------------------------------------------------------------------------------------------------------------------------------------------------------------------------------------------------------------------------------------------------------------------------------------------------------------------------------------------------------------------------------------------------------------------------------------------------------------------------------------------------------------------------------------------------------------------------------------------------------------------------------------------------------------------------------------------------------------------------------------------------------------------------------------------------------------------------------------------------------------------------------------------------------------------------------------------------------------------------------------------------------------------------------------------------------------------------------------------------------------------------------------------------------------------------------------------------------------------------------------------------------------------------------------------------------------------------------------------------------------------------------------------------|-----------------------------------------------------------------------------------------------------------------------------------------------------------------------------------------------------------------------------------------------------------------------------------------------------------------------------------------------------------------------------------------------------------------------------------------------------------------------------------------------------------------------------------------------------------------------------------------------------------------------------------------------------------------------------------------------------------------------------------------------------------------------------|-------------------------------------------------------------------------|
| 25-11-100-027-0000 | 7306 S DANTE AVE | Owned by City - | RS-3 | 8 SOUTH SHORE | Partially Verified | |
| | 1220 E 93RD ST | Owned by City - | RS-3 | 8 BURNSIDE | Partially Verified | |
| | 9645 S COTTAGE GROVE AVE | Owned by City - | M3-3 | 8 PULLMAN | Unverified | - |
| 20-26-220-022-0000 | 7302 S DANTE AVE | Owned by City - | RS-3 | 8 SOUTH SHORE | Partially Verified | - |
| 20-26-305-004-0000 | 1041 E 75TH ST | Owned by City - | C1-2 | 8 GREATER GRAND CROSSING | Unverified | |
| 20-26-419-001-0000 | 1302 E 78TH ST | Owned by City - | M1-2 | 8 AVALON PARK | Partially Verified | _ |
| 20-35-118-038-0000 | 8155 S ELLIS AVE | Owned by City - | RT-4 | 8 CHATHAM | Unverified | _ |
| 25-02-309-022-0000 | 928 E 93RD ST | Owned by City - | C1-1 | 8 BURNSIDE | Unverified | |
| 20-35-117-027-0000 | | | | | | |
| | 8158 S ELLIS AVE | Owned by City - | RT-4 | 8 CHATHAM | Unverified | - |
| 25-02-310-013-0000 | 9239 S DREXEL AVE | Owned by City - | RS-3 | 8 BURNSIDE | Unverified | - |
| 20-26-316-008-0000 | 7723 S DOBSON AVE | Owned by City - | RS-3 | 8 GREATER GRAND CROSSING | Unverified | - |
| 20-26-126-032-0000 | 946 E 75TH ST | Owned by City - | B3-2 | 8 GREATER GRAND CROSSING | Unverified | - |
| 25-02-113-001-0000 | 9001 S DAUPHIN AVE | Owned by City - | RT-4 | 8 BURNSIDE | Unverified | - |
| 25-02-309-006-0000 | 917 E 92ND PL | Owned by City - | RS-3 | 8 BURNSIDE | Partially Verified | - |
| 20-26-203-014-0000 | 1526 E 71ST PL | Owned by City - | RT-4 | 8 SOUTH SHORE | Unverified | _ |
| 25-02-315-020-0000 | 9350 S DAUPHIN AVE | Owned by City - | C1-2 | 8 CHATHAM | Unverified | _ |
| 25-02-113-003-0000 | 9005 S DAUPHIN AVE | Owned by City - | RT-4 | 8 BURNSIDE | Unverified | |
| 20-34-223-024-0000 | 8116 S COTTAGE GROVE AVE | Owned by City - | B3-2 | 8 CHATHAM | Unverified | |
| | | | | | Unverified | |
| 20-26-300-037-0000 | 818 E 76TH ST | Owned by City - | RS-3 | 8 GREATER GRAND CROSSING | | - |
| 25-02-313-002-0000 | 9205 S GREENWOOD AVE | Owned by City - | RS-3 | 8 BURNSIDE | Unverified | - |
| 25-02-318-005-0000 | 9445 S COTTAGE GROVE AVE | Owned by City - | C1-2 | 8 BURNSIDE | Partially Verified | - |
| 25-02-312-039-0000 | 1050 E 93RD ST | Owned by City - | B3-1 | 8 BURNSIDE | Unverified | - |
| 25-02-309-005-0000 | 915 E 93RD ST | Owned by City - | M1-1 | 8 BURNSIDE | Partially Verified | |
| 20-35-118-040-0000 | 8151 S ELLIS AVE | Owned by City - | RT-4 | 8 CHATHAM | Unverified | - |
| 20-26-403-041-0000 | 1425 E 75TH ST | Owned by City - | B3-2 | 8 SOUTH SHORE | Partially Verified | _ |
| 20-26-225-008-0000 | 7433 S KIMBARK AVE | Owned by City - | RS-3 | 8 SOUTH SHORE | Unverified | _ |
| 25-02-315-025-0000 | 9351 S COTTAGE GROVE AVE | Owned by City - | C1-2 | 8 CHATHAM | Unverified | |
| 20-26-404-018-0000 | 7526 S BLACKSTONE AVE | Owned by City - | RS-3 | 8 SOUTH SHORE | Unverified | |
| | | | | | | |
| 25-02-108-003-0000 | 8923 S DAUPHIN AVE | Owned by City - | RS-3 | 8 BURNSIDE | Partially Verified | - |
| 20-34-223-025-0000 | 8120 S COTTAGE GROVE AVE | Owned by City - | B3-2 | 8 CHATHAM | Unverified | - |
| 20-26-229-010-0000 | 7423 S BLACKSTONE AVE | Owned by City - | RS-3 | 8 SOUTH SHORE | Unverified | - |
| 20-36-114-031-0000 | 8141 S ANTHONY AVE | Owned by City - | M1-2 | 8 AVALON PARK | Unverified | - |
| 20-26-303-016-0000 | 7537 S INGLESIDE AVE | Owned by City - | RS-3 | 8 GREATER GRAND CROSSING | Unverified | |
| 25-02-400-020-0000 | 9159 S WOODLAWN AVE | Owned by City - | RS-3 | 8 BURNSIDE | Unverified | |
| 20-35-200-043-0000 | 7954 S AVALON AVE | Owned by City - | RS-2 | 8 AVALON PARK | Unverified | _ |
| 20-26-125-027-0000 | 900 E 75TH ST | | B3-2 | 8 GREATER GRAND CROSSING | | |
| | | Owned by City - | | | Partially Verified | - |
| 20-26-319-006-0000 | 7817 S DREXEL AVE | Owned by City - | RS-3 | 8 GREATER GRAND CROSSING | Unverified | - |
| 25-22-304-036-0000 | 142 E 116TH ST | Owned by City - | RS-3 | 9 WEST PULLMAN | Unverified | - |
| 25-35-100-010-0000 | 500 E 134TH ST | Owned by City - | RS-3 | 9 RIVERDALE | Unverified | - |
| 25-22-317-015-0000 | 354 E 118TH ST | Owned by City - | M1-1 | 9 WEST PULLMAN | Verified | 8/10/1983 - |
| 25-27-200-009-0000 | 12256 S COTTAGE GROVE AVE | Owned by City - | M3-3 | 9 RIVERDALE | Verified | 6/21/2007 - |
| | 9418 S BURNSIDE AVE | | RS-3 | 9 ROSELAND | Verified | 1/2/1996 - |
| 25-03-433-007-0000 | | Owned by City - | | | | |
| 25-15-303-009-0000 | 10717 S EDBROOKE AVE | Owned by City - | RS-3 | 9 ROSELAND | Verified | 9/27/1990 - |
| 25-28-415-006-0000 | 12319 S EDBROOKE AVE | Owned by City - | RS-2 | 9 WEST PULLMAN | Unverified | - |
| 25-22-301-006-0000 | 11527 S MICHIGAN AVE | Owned by City - | C1-1 | 9 WEST PULLMAN | Unverified | |
| 25-22-301-050-0000 | 11507 S MICHIGAN AVE | Owned by City - | C1-1 | 9 WEST PULLMAN | Unverified | _ |
| 25-22-301-051-0000 | 11507 S MICHIGAN AVE | Owned by City - | C1-1 | 9 WEST PULLMAN | Unverified | _ |
| 25-15-118-008-0000 | 10521 S STATE ST | Owned by City - | RS-3 | 9 ROSELAND | Unverified | |
| | | | | | | - |
| 25-15-119-058-0000 | 10600 S MICHIGAN AVE | Owned by City - | RS-3 | 9 ROSELAND | Unverified | - |
| 25-15-120-001-0000 | 10501 S MICHIGAN AVE | Owned by City - | C1-1 | 9 ROSELAND | Unverified | - |
| 25-34-106-020-0000 | 13013 S EBERHART AVE | Owned by City - | C2-1 | 9 RIVERDALE | Unverified | - |
| 25-27-102-029-0000 | 11940 S MICHIGAN AVE | Owned by City - | B3-1 | 9 WEST PULLMAN | Unverified | |
| 25-22-320-024-0000 | 11840 S MICHIGAN AVE | Owned by City - | B3-2 | 9 WEST PULLMAN | Unverified | _ |
| 25-22-320-025-0000 | 11846 S MICHIGAN AVE | Owned by City - | B3-2 | 9 WEST PULLMAN | Unverified | _ |
| 25-22-321-004-0000 | 11841 S MICHIGAN AVE | | B3-2 | 9 WEST PULLMAN | Unverified | |
| | | Owned by City - | | | | - |
| 25-03-400-012-0000 | 429 E 91ST ST | Owned by City - | RS-2 | 9 CHATHAM | Unverified | - |
| 25-15-309-023-0000 | 10822 S MICHIGAN AVE | Owned by City - | B3-2 | 9 ROSELAND | Unverified | - |
| 25-15-318-019-0000 | 10947 S MICHIGAN AVE | Owned by City - | B3-2 | 9 ROSELAND | Unverified | - |
| 25-09-412-008-0000 | 10023 S WENTWORTH AVE | | | | | |
| | 10023 3 WEINT WORTH AVE | Owned by City - | RS-2 | 9 ROSELAND | Unverified | - |
| 25-09-422-025-0000 | 10120 S LAFAYETTE AVE | | RS-2 RS-2 | 9 ROSELAND 9 ROSELAND | Unverified Unverified | |
| 25-09-422-025-0000 25-03-433-008-0000 | | Owned by City - Owned by City - | | | | |
| 25-03-433-008-0000 | 10120 S LAFAYETTE AVE 9424 S BURNSIDE AVE | Owned by City - Owned by City - Owned by City - | RS-2 RS-3 | 9 ROSELAND 9 ROSELAND | Unverified Unverified | - - - - |
| 25-03-433-008-0000 25-10-310-035-0000 | 10120 S LAFAYETTE AVE 9424 S BURNSIDE AVE 10059 S MICHIGAN AVE | Owned by City - Owned by City - Owned by City - Owned by City - | RS-2 RS-3 C1-1 | 9 ROSELAND 9 ROSELAND 9 ROSELAND | Unverified Unverified Unverified | |
| 25-03-433-008-0000 25-10-310-035-0000 25-15-322-027-0000 | 10120 S LAFAYETTE AVE 9424 S BURNSIDE AVE 10059 S MICHIGAN AVE 11038 S EDBROOKE AVE | Owned by City - | RS-2 RS-3 C1-1 RT-4 | 9 ROSELAND 9 ROSELAND 9 ROSELAND 9 ROSELAND | Unverified Unverified Unverified Unverified | |
| 25-03-433-008-0000 25-10-310-035-0000 25-15-322-027-0000 25-22-101-008-0000 | 10120 S LAFAYETTE AVE 9424 S BURNSIDE AVE 10059 S MICHIGAN AVE 11038 S EDBROOKE AVE 23 E 111TH PL | Owned by City - | RS-2 RS-3 C1-1 RT-4 B3-2 | 9 ROSELAND 9 ROSELAND 9 ROSELAND 9 ROSELAND 9 ROSELAND | Unverified Unverified Unverified Unverified Unverified | |
| 25-03-433-008-0000 25-10-310-035-0000 25-15-322-027-0000 25-22-101-008-0000 25-22-101-009-0000 | 10120 S LAFAYETTE AVE 9424 S BURNSIDE AVE 10059 S MICHIGAN AVE 11038 S EDBROOKE AVE 23 E 111TH PL 25 E 111TH PL | Owned by City - | RS-2 RS-3 C1-1 RT-4 B3-2 B3-2 | 9 ROSELAND 9 ROSELAND 9 ROSELAND 9 ROSELAND 9 ROSELAND 9 ROSELAND | Unverified Unverified Unverified Unverified Unverified Unverified | |
| 25-03-433-008-0000 25-10-310-035-0000 25-15-322-027-0000 25-22-101-008-0000 25-22-101-009-0000 25-10-324-003-0000 | 10120 S LAFAYETTE AVE 9424 S BURNSIDE AVE 10059 S MICHIGAN AVE 11038 S EDBROOKE AVE 23 E 111TH PL 10207 S MICHIGAN AVE | Owned by City - | RS-2 RS-3 C1-1 RT-4 B3-2 B3-2 C1-1 | 9 ROSELAND | Unverified Unverified Unverified Unverified Unverified Unverified Unverified | |
| 25-03-433-008-0000 25-10-310-035-0000 25-15-322-027-0000 25-22-101-008-0000 25-22-101-009-0000 | 10120 S LAFAYETTE AVE 9424 S BURNSIDE AVE 10059 S MICHIGAN AVE 11038 S EDBROOKE AVE 23 E 111TH PL 25 E 111TH PL | Owned by City - | RS-2 RS-3 C1-1 RT-4 B3-2 B3-2 | 9 ROSELAND 9 ROSELAND 9 ROSELAND 9 ROSELAND 9 ROSELAND 9 ROSELAND | Unverified Unverified Unverified Unverified Unverified Unverified | |
| 25-03-433-008-0000 25-10-310-035-0000 25-15-322-027-0000 25-22-101-008-0000 25-22-101-009-0000 25-10-324-003-0000 | 10120 S LAFAYETTE AVE 9424 S BURNSIDE AVE 10059 S MICHIGAN AVE 11038 S EDBROOKE AVE 23 E 111TH PL 10207 S MICHIGAN AVE | Owned by City - | RS-2 RS-3 C1-1 RT-4 B3-2 B3-2 C1-1 | 9 ROSELAND | Unverified Unverified Unverified Unverified Unverified Unverified Unverified | |
| 25-03-433-008-0000 25-10-310-035-0000 25-15-32-027-0000 25-22-101-008-0000 25-22-101-009-0000 25-10-324-003-0000 25-22-112-030-0000 | 10120 S LAFAYETTE AVE 9424 S BURNSIDE AVE 10059 S MICHIGAN AVE 11038 S EDBROOKE AVE 23 E 111TH PL 25 E 111TH PL 10207 S MICHIGAN AVE 11310 S EDBROOKE AVE | Owned by City - | RS-2 RS-3 C1-1 RT-4 B3-2 B3-2 C1-1 RS-3 | 9 ROSELAND | Unverified Unverified Unverified Unverified Unverified Unverified Unverified Unverified | |
| 25-03-433-008-0000 25-10-310-035-0000 25-15-322-027-0000 25-22-101-008-0000 25-22-101-009-0000 25-10-324-003-0000 25-22-307-025-0000 25-22-307-025-0000 25-22-309-018-0000 | 10120 S LAFAYETTE AVE 9424 S BUNNSIDE AVE 10059 S MICHIGAN AVE 11038 S EDBROOKE AVE 23 E 111TH PL 12207 S MICHIGAN AVE 11310 S EDBROOKE AVE 11310 S EDBROOKE AVE 11524 S MICHIGAN AVE | Owned by City - | RS-2 RS-3 C1-1 RT-4 B3-2 B3-2 C1-1 RS-3 C1-1 | 9 ROSELAND | Unverified | |
| 25-03-433-008-0000 25-10-310-035-0000 25-15-322-027-0000 25-22-101-008-0000 25-22-101-009-0000 25-10-324-003-0000 25-22-112-030-0000 25-22-307-025-0000 25-22-307-025-0000 25-22-312-020-0000 | 10120 S LAFAYETTE AVE 9424 5 BURNSIDE AVE 10059 S MICHIGAN AVE 11038 S EDBROOKE AVE 23 E 111TH PL 10207 S MICHIGAN AVE 11310 S EDBROOKE AVE 11514 5 MICHIGAN AVE 11514 5 MICHIGAN AVE 341 E 116TH ST | Owned by City - | RS-2 RS-3 C1-1 RT-4 B3-2 B3-2 C1-1 RS-3 C1-1 B3-1 RS-3 | 9 ROSELAND 9 WEST PULLMAN 9 WEST PULLMAN 9 WEST PULLMAN | Unverified | |
| 25-03-433-008-0000 25-10-310-035-0000 25-15-322-027-0000 25-22-101-008-0000 25-22-101-009-0000 25-10-324-003-0000 25-22-312-030-0000 25-22-307-025-0000 25-22-309-018-0000 25-22-318-023-0000 25-22-318-023-0000 | 10120 S LAFAYETTE AVE 9424 S BUNNSIDE AVE 10059 S MICHIGAN AVE 11038 S EDBROOKE AVE 23 E 111TH PL 12207 S MICHIGAN AVE 11310 S EDBROOKE AVE 11310 S EDBROOKE AVE 11516 S MICHIGAN AVE 11716 S MICHIGAN AVE 341 E 116TH ST | Owned by City - | RS-2 RS-3 C1-1 RT-4 B3-2 B3-2 C1-1 RS-3 C1-1 B3-1 RS-3 B3-2 | 9 ROSELAND 9 WEST PULLMAN 9 WEST PULLMAN 9 WEST PULLMAN 9 WEST PULLMAN | Unverified | |
| 25-03-433-008-0000 25-10-310-035-00000 25-12-322-027-0000 25-22-101-008-0000 25-22-101-009-0000 25-22-112-030-0000 25-22-312-030-0000 25-22-312-020-0000 25-22-312-020-0000 25-22-318-023-0000 25-22-318-023-0000 25-22-318-021-00000 | 10120 S LAFAYETTE AVE 9424 S BURNSIDE AVE 10059 S MICHIGAN AVE 11038 S EDBROOKE AVE 23 E 111TH PL 10207 S MICHIGAN AVE 11310 S EDBROOKE AVE 11310 S EDBROOKE AVE 11524 S MICHIGAN AVE 11716 S MICHIGAN AVE 341 E 1167H ST 11808 S MICHIGAN AVE 11808 S MICHIGAN AVE | Owned by City - | RS-2 RS-3 C1-1 RT-4 B3-2 B3-2 C1-1 RS-3 C1-1 B3-1 RS-3 B3-2 B3-2 | 9 ROSELAND 9 WEST PULLMAN 9 WEST PULLMAN 9 WEST PULLMAN 9 WEST PULLMAN | Unverified | |
| 25-03-433-008-0000 25-10-310-035-0000 25-12-312-037-0000 25-22-101-008-0000 25-22-101-009-0000 25-22-112-030-0000 25-22-317-025-0000 25-22-307-025-0000 25-22-318-021-0000 25-22-318-021-0000 25-22-318-021-0000 25-22-319-001-0000 25-12-112-029-0000 | 10120 S LAFAYETTE AVE 9424 S BURNSIDE AVE 10059 S MICHIGAN AVE 11038 S EDBROOKE AVE 23 E 111TH PL 10207 S MICHIGAN AVE 11310 S EDBROOKE AVE 11310 S EDBROOKE AVE 11624 S MICHIGAN AVE 11716 S MICHIGAN AVE 341 E 116TH ST 11808 S MICHIGAN AVE 11801 S MICHIGAN AVE 10500 S MICHIGAN AVE | Owned by City - | RS-2 RS-3 C1-1 RT-4 B3-2 B3-2 C1-1 RS-3 C1-1 B3-1 RS-3 B3-2 B3-2 RM-5 | 9 ROSELAND 9 WEST PULLMAN | Unverified | |
| 25-03-433-008-0000 25-10-310-035-0000 25-12-2027-0000 25-22-101-008-0000 25-22-101-009-0000 25-22-112-030-0000 25-22-307-025-0000 25-22-309-018-0000 25-22-318-023-0000 25-22-318-023-0000 25-22-318-023-0000 25-22-319-01-0000 25-14-102-048-0000 | 10120 S LAFAYETTE AVE 9424 S BUNNSIDE AVE 10059 S MICHIGAN AVE 11038 S EDBROOKE AVE 23 E 111TH PL 12207 S MICHIGAN AVE 11310 S EDBROOKE AVE 11310 S EDBROOKE AVE 11516 S MICHIGAN AVE 11716 S MICHIGAN AVE 11716 S MICHIGAN AVE 11808 S MICHIGAN AVE 11801 S MICHIGAN AVE | Owned by City - | RS-2 RS-3 C1-1 RT-4 B3-2 B3-2 C1-1 RS-3 C1-1 B3-1 RS-3 B3-2 B3-2 RM-5 RS-3 | 9 ROSELAND 9 WEST PULLMAN 9 PULLMAN 9 PULLMAN 9 PULLMAN | Unverified | |
| 25-03-433-008-0000 25-10-310-035-0000 25-12-101-008-0000 25-22-101-008-0000 25-22-101-009-0000 25-22-112-030-0000 25-22-312-0000 25-22-312-020-0000 25-22-318-023-0000 25-22-318-023-0000 25-22-319-001-0000 25-14-102-048-0000 25-14-102-048-0000 25-15-121-032-00000 | 10120 S LAFAYETTE AVE 9424 S BURNSIDE AVE 10059 S MICHIGAN AVE 11038 S EDBROOKE AVE 23 E 111TH PL 10207 S MICHIGAN AVE 11310 S EDBROOKE AVE 11310 S EDBROOKE AVE 11310 S EDBROOKE AVE 11624 S MICHIGAN AVE 11716 S MICHIGAN AVE 11808 S MICHIGAN AVE 11808 S MICHIGAN AVE 11801 S MICHIGAN AVE 11801 S MICHIGAN AVE 11801 S MICHIGAN AVE 11803 S MICHIGAN AVE | Owned by City - | RS-2 RS-3 C1-1 RT-4 B3-2 B3-2 C1-1 RS-3 C1-1 B3-1 RS-3 B3-2 B3-2 RM-5 RS-3 | 9 ROSELAND 9 WEST PULLMAN 9 PULLMAN 9 PULLMAN 9 PULLMAN | Unverified | |
| 25-03-433-008-0000 25-10-310-035-0000 25-12-2027-0000 25-22-101-008-0000 25-22-101-009-0000 25-22-112-030-0000 25-22-307-025-0000 25-22-309-018-0000 25-22-318-023-0000 25-22-318-023-0000 25-22-318-023-0000 25-22-319-01-0000 25-14-102-048-0000 | 10120 S LAFAYETTE AVE 9424 S BUNNSIDE AVE 10059 S MICHIGAN AVE 11038 S EDBROOKE AVE 23 E 111TH PL 12207 S MICHIGAN AVE 11310 S EDBROOKE AVE 11310 S EDBROOKE AVE 11516 S MICHIGAN AVE 11716 S MICHIGAN AVE 11716 S MICHIGAN AVE 11808 S MICHIGAN AVE 11801 S MICHIGAN AVE | Owned by City - | RS-2 RS-3 C1-1 RT-4 B3-2 B3-2 C1-1 RS-3 C1-1 B3-1 RS-3 B3-2 B3-2 RM-5 RS-3 | 9 ROSELAND 9 WEST PULLMAN 9 PULLMAN 9 PULLMAN 9 PULLMAN | Unverified | |
| 25-03-433-008-0000 25-10-310-035-0000 25-12-101-008-0000 25-22-101-008-0000 25-22-101-009-0000 25-22-112-030-0000 25-22-312-0000 25-22-312-020-0000 25-22-318-023-0000 25-22-318-023-0000 25-22-319-001-0000 25-14-102-048-0000 25-14-102-048-0000 25-15-121-032-00000 | 10120 S LAFAYETTE AVE 9424 S BURNSIDE AVE 10059 S MICHIGAN AVE 11038 S EDBROOKE AVE 23 E 111TH PL 10207 S MICHIGAN AVE 11310 S EDBROOKE AVE 11310 S EDBROOKE AVE 11310 S EDBROOKE AVE 11624 S MICHIGAN AVE 11716 S MICHIGAN AVE 11808 S MICHIGAN AVE 11808 S MICHIGAN AVE 11801 S MICHIGAN AVE 11801 S MICHIGAN AVE 11801 S MICHIGAN AVE 11803 S MICHIGAN AVE | Owned by City - | RS-2 RS-3 C1-1 RT-4 B3-2 B3-2 C1-1 RS-3 C1-1 B3-1 RS-3 B3-2 B3-2 RM-5 RS-3 | 9 ROSELAND 9 WEST PULLMAN 9 PULLMAN 9 PULLMAN 9 PULLMAN | Unverified | |
| 25-03-433-008-0000 25-10-310-035-0000 25-12-2027-0000 25-22-101-008-0000 25-22-101-009-0000 25-22-112-030-0000 25-22-307-025-0000 25-22-307-025-0000 25-22-318-020-0000 25-22-318-020-0000 25-22-318-020-0000 25-14-102-048-0000 25-14-102-048-0000 25-15-512-1032-00000 25-15-512-2048-0000 | 10120 S LAFAYETTE AVE 9424 S BURNISIDE AVE 10059 S MICHIGAN AVE 11038 S EDBROOKE AVE 23 E 111TH PL 10207 S MICHIGAN AVE 11310 S EDBROOKE AVE 11310 S EDBROOKE AVE 11310 S EDBROOKE AVE 11716 S MICHIGAN AVE 11716 S MICHIGAN AVE 11716 S MICHIGAN AVE 11801 S MICHIGAN AVE 10500 S MARYLAND AVE 10500 S MARYLAND AVE 10525 S EDBROOKE AVE 10410 S CORLISS AVE | Owned by City - | RS-2 RS-3 C1-1 RT-4 B3-2 B3-2 C1-1 RS-3 C1-1 B3-1 RS-3 B3-2 B3-2 RM-5 RS-3 RS-3 | 9 ROSELAND 9 WEST PULLMAN 9 PUSELAND 9 PULLMAN 9 PULLMAN 9 PULLMAN 9 PULLMAN 9 ROSELAND 9 ROSELAND | Unverified | |
| 25-03-433-008-0000 25-10-310-035-00000 25-12-101-008-00000 25-22-101-008-00000 25-22-101-009-00000 25-22-112-030-00000 25-22-312-00000000000000000000000000000000 | 10120 S LAFAYETTE AVE 9424 S BURNSIDE AVE 10059 S MICHIGAN AVE 11038 S EDBROOKE AVE 23 E 111TH PL 10207 S MICHIGAN AVE 11310 S EDBROOKE AVE 11310 S EDBROOKE AVE 11310 S EDBROOKE AVE 11524 S MICHIGAN AVE 11716 S MICHIGAN AVE 11624 S MICHIGAN AVE 11808 S MICHIGAN AVE 11801 S MICHIGAN AVE 11801 S MICHIGAN AVE 10500 S MARYLAND AVE 10546 S MARYLAND AVE 10545 S EDBROOKE AVE 10410 S CORLUSS AVE 12255 S COTTAGE GROVE AVE 27 E 119TH ST | Owned by City - | RS-2 RS-3 C1-1 RT-4 B3-2 C1-1 RS-3 C1-1 B3-1 RS-3 B3-2 RM-5 RS-3 RS-3 RS-3 RS-3 RS-3 RS-3 RS-3 | 9 ROSELAND 9 WEST PULLMAN 9 PULLMAN 9 PULLMAN 9 PULLMAN 9 PULLMAN 9 ROSELAND 9 PULLMAN 9 ROSELAND | Unverified | |
| 25-03-433-008-0000 25-10-310-035-0000 25-12-101-008-0000 25-22-101-008-0000 25-22-101-009-0000 25-22-101-009-0000 25-22-307-025-0000 25-22-307-025-0000 25-22-319-001-0000 25-22-318-021-0000 25-22-319-001-0000 25-14-102-029-0000 25-14-102-048-0000 25-15-212-048-0000 25-15-212-048-0000 25-27-200-0110-0000 25-27-200-0110-0000 25-27-200-0110-0000 25-27-100-012-0000 25-27-308-0000 | 10120 S LAFAYETTE AVE 9424 S BUNNSIDE AVE 10059 S MICHIGAN AVE 11038 S EDBROOKE AVE 23 E 111TH PL 12207 S MICHIGAN AVE 11310 S EDBROOKE AVE 11310 S EDBROOKE AVE 11516 S MICHIGAN AVE 11716 S MICHIGAN AVE 11716 S MICHIGAN AVE 11801 S MICHIGAN AVE 11801 S MICHIGAN AVE 11801 S MICHIGAN AVE 11801 S MICHIGAN AVE 10500 S MARYLAND AVE 10540 S MARYLAND AVE 10540 S EDBROOKE AVE 10410 S CORLISS AVE 12256 S COTTAGE GROVE AVE 27 E 119TH ST 124 E 116TH ST | Owned by City | RS-2 RS-3 C1-1 RT-4 B3-2 C1-1 RS-3 G1-1 B3-1 RS-3 B3-2 B3-2 B3-2 RM-5 RS-3 RS-3 M3-3 B3-1 C1-1 | 9 ROSELAND 9 WEST PULLMAN 9 PULLMAN 9 PULLMAN 9 PULLMAN 9 PULLMAN 9 ROSELAND 9 PULLMAN 9 ROSELAND | Unverified | 8/30/2005 - |
| 25-03-433-008-0000 25-10-310-035-0000 25-15-32-027-0000 25-22-101-008-0000 25-22-101-009-0000 25-22-101-009-0000 25-22-307-025-0000 25-22-309-018-0000 25-22-312-020-0000 25-22-318-001-0000 25-22-318-001-0000 25-14-102-029-0000 25-14-102-048-0000 25-15-121-032-0000 25-15-121-032-0000 25-17-100-010-0000 25-27-200-010-0000 25-27-200-010-0000 25-22-318-0010-0000 25-22-318-0010-0000 25-22-318-0010-0000 25-22-318-0010-0000 25-22-318-0010-0000 25-22-318-0010-0000 | 10120 S LAFAYETTE AVE 9424 S BURNSIDE AVE 10059 S MICHIGAN AVE 11038 S EDBROOKE AVE 23 E 111TH PL 12027 S MICHIGAN AVE 11310 S EDBROOKE AVE 11310 S EDBROOKE AVE 11310 S EDBROOKE AVE 11715 S MICHIGAN AVE 11715 S MICHIGAN AVE 11715 S MICHIGAN AVE 11800 S MICHIGAN AVE 11801 S MICHIGAN AVE 110500 S MARYLAND AVE 10546 S MARYLAND AVE 10525 S EDBROOKE AVE 10410 S CORLISS AVE 12256 S COTTAGE GROVE AVE 27 E 119TH ST 241 E 116TH ST | Owned by City | RS-2 RS-3 C1-1 RT-4 B3-2 C1-1 RS-3 C1-1 B3-1 RS-3 B3-2 B3-2 RM-5 RS-3 RS-3 RS-3 RS-3 RS-3 RS-3 RS-3 RS-3 | 9 ROSELAND 9 WEST PULLMAN 9 WEST PULLMAN 9 WEST PULLMAN 9 WEST PULLMAN 9 ULLMAN 9 PULLMAN 9 PULLMAN 9 PULLMAN 9 PULLMAN 9 PULLMAN 9 ROSELAND 9 PULLMAN 9 ROSELAND | Unverified Verified Verified Verified | 8/30/2005 - 6/3/2002 - |
| 25-03-433-008-0000 25-10-310-035-00000 25-12-101-008-00000 25-22-101-008-00000 25-22-101-008-00000 25-22-112-030-00000 25-22-310-002-00000 25-22-310-002-00000 25-22-310-002-00000 25-22-318-002-00000 25-22-318-002-00000 25-12-12-008-00000 25-12-12-008-00000 25-15-121-008-000000 25-15-212-048-00000 25-15-212-048-0000000000000000000000000000000000 | 10120 S LAFAYETTE AVE 9424 S BURNSIDE AVE 10059 S MICHIGAN AVE 11038 S EDBROOKE AVE 23 E 111TH PL 10207 S MICHIGAN AVE 11310 S EDBROOKE AVE 11310 S EDBROOKE AVE 11310 S EDBROOKE AVE 11624 S MICHIGAN AVE 11716 S MICHIGAN AVE 11808 S MICHIGAN AVE 11801 S MICHIGAN AVE 11801 S MICHIGAN AVE 11801 S MICHIGAN AVE 10505 S MARYLAND AVE 10545 S MARYLAND AVE 10410 S CORUSS AVE 10410 S CORUSS AVE 12256 S COTTAGE GROVE AVE 27 E 119TH ST 124 E 116TH ST 201 E 116TH ST 201 E 116TH ST | Owned by City | RS-2 RS-3 C1-1 RT-4 B3-2 C1-1 RS-3 C1-1 B3-1 RS-3 B3-2 RM-5 RS-3 RS-3 RS-3 RS-3 RS-3 RS-3 RS-3 RS-3 | 9 ROSELAND 9 WEST PULLMAN 9 PULLMAN 9 PULLMAN 9 PULLMAN 9 PULLMAN 9 ROSELAND 9 PULLMAN 9 ROSELAND 9 WEST PULLMAN | Unverified Verified Verified Verified Verified | 8/30/2005 - 6/3/2002 - 2/5/2002 - |
| 25-03-433-008-0000 25-10-310-035-0000 25-12-101-008-0000 25-22-101-008-0000 25-22-101-009-0000 25-22-101-009-0000 25-22-307-025-0000 25-22-307-025-0000 25-22-310-009-0000 25-22-310-0000 25-22-310-0000 25-22-310-0000 25-14-102-048-0000 25-14-102-048-0000 25-15-121-048-0000 25-15-212-048-0000 25-27-200-010-0000 25-27-200-010-0000 25-27-200-011-00000 25-27-301-001-00000 25-22-311-001-00000 25-15-15-121-018-00000 25-15-15-121-018-00000 25-15-15-121-018-00000 25-15-15-121-018-00000 25-15-15-121-018-00000 25-15-15-121-018-00000 25-15-15-121-018-00000 25-15-15-121-018-0000000000000000000000000000000 | 10120 S LAFAYETTE AVE 9424 S BUNNSIDE AVE 10059 S MICHIGAN AVE 11038 S EDBROOKE AVE 23 E 111TH PL 12207 S MICHIGAN AVE 11310 S EDBROOKE AVE 11310 S EDBROOKE AVE 11515 S MICHIGAN AVE 11716 S MICHIGAN AVE 11716 S MICHIGAN AVE 11716 S MICHIGAN AVE 11801 S MICHIGAN AVE 11901 S MICHIGAN AVE 10500 S MARYLAND AVE 10546 S MARYLAND AVE 10546 S COTTAGE GROVE AVE 127 E 119TH ST 124 E 116TH ST 1016 S EDBROOKE AVE 9309 S EVANS AVE | Owned by City | RS-2 RS-3 C1-1 RT-4 B3-2 C1-1 RS-3 C1-1 B3-1 RS-3 B3-2 B3-2 RM-5 RS-3 RS-3 RS-3 RS-3 RS-3 RS-3 RS-3 RS-3 | 9 ROSELAND 9 WEST PULLMAN 9 PULLMAN 9 PULLMAN 9 PULLMAN 9 PULLMAN 9 ROSELAND 9 PULLMAN 9 RUST PULLMAN 9 ROSELAND 9 PULLMAN 9 RUST PULLMAN 9 ROSELAND 9 WEST PULLMAN | Unverified Verified Verified Verified Verified Verified | 8/30/2005 - 6/3/2002 - 2/5/2002 - 1/12/1995 - |
| 25-03-433-008-0000 25-10-310-035-0000 25-12-101-008-0000 25-22-101-008-0000 25-22-101-009-0000 25-22-312-0000 25-22-312-0000 25-22-312-0000 25-22-312-0000 25-22-312-0000 25-22-312-00000 25-22-312-00000 25-12-110-0000 25-11-102-00000 25-15-121-032-0000 25-15-121-032-0000 25-15-121-032-0000 25-15-121-032-0000 25-15-322-018-0000 25-15-322-018-0000 25-22-311-001-0000 25-22-311-001-0000 25-22-311-001-0000 25-22-311-001-0000 25-22-311-001-0000 25-22-311-001-0000 25-22-311-001-0000 25-23-311-001-0000 25-23-311-001-0000 25-33-342-002-0000 25-33-342-002-0000 25-33-342-002-0000 | 10120 S LAFAYETTE AVE 9424 S BURNISIDE AVE 10059 S MICHIGAN AVE 11038 S EDBROOKE AVE 23 E 111TH PL 12027 S MICHIGAN AVE 11310 S EDBROOKE AVE 11310 S EDBROOKE AVE 11310 S EDBROOKE AVE 11716 S MICHIGAN AVE 11716 S MICHIGAN AVE 11801 S MICHIGAN AVE 112050 S MARYLAND AVE 10546 S MARYLAND AVE 10546 S CORLISS AVE 10540 S CORLISS AVE 12256 S COTTAGE GROVE AVE 27 E 119TH ST 124 E 116TH ST 1016 S EDBROOKE AVE 10309 S EVANS AVE 12544 S VALLACE ST | Owned by City | RS-2 RS-3 C1-1 RT-4 B3-2 C1-1 RS-3 G1-1 B3-1 RS-3 RS-3 RS-3 RS-3 RS-3 RS-3 RS-3 RS-3 | 9 ROSELAND 9 WEST PULLMAN 9 WEST PULLMAN 9 WEST PULLMAN 9 WEST PULLMAN 9 ROSELAND 9 PULLMAN 9 ROSELAND 9 ROSELAND 9 WEST PULLMAN 9 ROSELAND 9 CHATHAM 9 ROSELAND | Unverified Verified Verified Verified Verified Verified Verified Verified Verified | 8/30/2005 - 6/3/2002 - 2/5/2002 - |
| 25-03-433-008-0000 25-10-310-035-0000 25-12-101-008-0000 25-22-101-008-0000 25-22-101-009-0000 25-22-101-009-0000 25-22-307-025-0000 25-22-307-025-0000 25-22-310-009-0000 25-22-310-0000 25-22-310-0000 25-22-310-0000 25-14-102-048-0000 25-14-102-048-0000 25-15-121-048-0000 25-15-212-048-0000 25-27-200-010-0000 25-27-200-010-0000 25-27-200-011-00000 25-27-301-001-00000 25-22-311-001-00000 25-15-15-121-018-00000 25-15-15-121-018-00000 25-15-15-121-018-00000 25-15-15-121-018-00000 25-15-15-121-018-00000 25-15-15-121-018-00000 25-15-15-121-018-00000 25-15-15-121-018-0000000000000000000000000000000 | 10120 S LAFAYETTE AVE 9424 S BURNSIDE AVE 10059 S MICHIGAN AVE 11038 S EDBROOKE AVE 23 E 111TH PL 10207 S MICHIGAN AVE 11310 S EDBROOKE AVE 11310 S EDBROOKE AVE 11310 S EDBROOKE AVE 11624 S MICHIGAN AVE 11716 S MICHIGAN AVE 11808 S MICHIGAN AVE 11801 S MICHIGAN AVE 11801 S MICHIGAN AVE 10500 S MARYLAND AVE 10540 S MARYLAND AVE 10540 S EDBROOKE AVE 10410 S CORLUSS AVE 12256 S COTTAGE GROVE AVE 27 E 119TH ST 124 E 116TH ST 11016 S EDBROOKE AVE 9309 S EVANS AVE 12544 S WALLACE ST 128 E 116TH ST | Owned by City | RS-2 RS-3 C1-1 RT-4 B3-2 C1-1 RS-3 C1-1 B3-1 RS-3 B3-2 B3-2 RM-5 RS-3 RS-3 RS-3 RS-3 RS-3 RS-3 RS-3 RS-3 | 9 ROSELAND 9 WEST PULLMAN 9 PULLMAN 9 PULLMAN 9 PULLMAN 9 PULLMAN 9 ROSELAND 9 PULLMAN 9 RUST PULLMAN 9 ROSELAND 9 PULLMAN 9 RUST PULLMAN 9 ROSELAND 9 WEST PULLMAN | Unverified Verified Verified Verified Verified Verified Verified Verified Verified Verified Unverified | 8/30/2005 - 6/3/2002 - 2/5/2002 - 1/12/1995 - |
| 25-03-433-008-0000 25-10-310-035-0000 25-12-101-008-0000 25-22-101-008-0000 25-22-101-009-0000 25-22-312-0000 25-22-312-0000 25-22-312-0000 25-22-312-0000 25-22-312-0000 25-22-312-00000 25-22-312-00000 25-12-110-0000 25-11-102-00000 25-15-121-032-0000 25-15-121-032-0000 25-15-121-032-0000 25-15-121-032-0000 25-15-322-018-0000 25-15-322-018-0000 25-22-311-001-0000 25-22-311-001-0000 25-22-311-001-0000 25-22-311-001-0000 25-22-311-001-0000 25-22-311-001-0000 25-22-311-001-0000 25-23-311-001-0000 25-23-311-001-0000 25-33-342-002-0000 25-33-342-002-0000 25-33-342-002-0000 | 10120 S LAFAYETTE AVE 9424 S BURNISIDE AVE 10059 S MICHIGAN AVE 11038 S EDBROOKE AVE 23 E 111TH PL 12027 S MICHIGAN AVE 11310 S EDBROOKE AVE 11310 S EDBROOKE AVE 11310 S EDBROOKE AVE 11716 S MICHIGAN AVE 11716 S MICHIGAN AVE 11801 S MICHIGAN AVE 112050 S MARYLAND AVE 10546 S MARYLAND AVE 10546 S CORLISS AVE 10540 S CORLISS AVE 12256 S COTTAGE GROVE AVE 27 E 119TH ST 124 E 116TH ST 1016 S EDBROOKE AVE 10309 S EVANS AVE 12544 S VALLACE ST | Owned by City | RS-2 RS-3 C1-1 RT-4 B3-2 C1-1 RS-3 G1-1 B3-1 RS-3 RS-3 RS-3 RS-3 RS-3 RS-3 RS-3 RS-3 | 9 ROSELAND 9 WEST PULLMAN 9 WEST PULLMAN 9 WEST PULLMAN 9 WEST PULLMAN 9 ROSELAND 9 PULLMAN 9 ROSELAND 9 ROSELAND 9 WEST PULLMAN 9 ROSELAND 9 CHATHAM 9 ROSELAND | Unverified Verified Verified Verified Verified Verified Verified Verified Verified | 8/30/2005 - 6/3/2002 - 2/5/2002 - 1/12/1995 - |
| 25-03-433-008-0000 25-10-310-035-00000 25-12-101-008-00000 25-22-101-008-00000 25-22-101-008-00000 25-22-112-030-00000 25-22-312-030-00000 25-22-312-030-00000 25-22-312-030-00000 25-22-318-023-00000 25-22-318-001-00000 25-14-102-048-00000 25-15-121-032-00000 25-15-212-048-00000 25-15-212-048-00000 25-27-100-012-00000 25-27-100-012-00000 25-27-100-012-00000 25-27-100-012-0000000000000000000000000000 | 10120 S LAFAYETTE AVE 9424 S BURNSIDE AVE 10059 S MICHIGAN AVE 11038 S EDBROOKE AVE 23 E 111TH PL 10207 S MICHIGAN AVE 11310 S EDBROOKE AVE 11310 S EDBROOKE AVE 11310 S EDBROOKE AVE 11624 S MICHIGAN AVE 11716 S MICHIGAN AVE 11808 S MICHIGAN AVE 11801 S MICHIGAN AVE 11801 S MICHIGAN AVE 10500 S MARYLAND AVE 10540 S MARYLAND AVE 10540 S EDBROOKE AVE 10410 S CORLUSS AVE 12256 S COTTAGE GROVE AVE 27 E 119TH ST 124 E 116TH ST 11016 S EDBROOKE AVE 9309 S EVANS AVE 12544 S WALLACE ST 128 E 116TH ST | Owned by City | RS-2 RS-3 C1-1 RT-4 B3-2 C1-1 RS-3 C1-1 B3-1 RS-3 RS-3 RS-3 RS-3 RS-3 RS-3 RS-3 RS-3 | 9 ROSELAND 9 WEST PULLMAN 9 PULLMAN 9 PULLMAN 9 PULLMAN 9 PULLMAN 9 ROSELAND 9 PULLMAN 9 ROSELAND 9 WEST PULLMAN 9 ROSELAND 9 CHATHAM 9 ROSELAND 9 CHATHAM 9 ROSELAND | Unverified Verified Verified Verified Verified Verified Verified Verified Verified Verified Unverified | 8/30/2005 - - 6/3/2002 - 2/5/2002 - 1/12/1995 - 12/3/2018 - |
| 25-03-433-008-0000 25-10-310-035-0000 25-12-101-008-0000 25-22-101-008-0000 25-22-101-009-0000 25-22-312-0000 25-22-312-0000 25-22-312-0000 25-22-312-0000 25-22-312-0000 25-22-312-00000 25-12-102-0000 25-12-112-00000 25-13-112-00000 25-15-121-032-0000 25-15-121-032-0000 25-15-121-032-0000 25-15-121-032-0000 25-15-121-032-0000 25-15-121-032-0000 25-22-310-010-0000 25-22-310-010-0000 25-22-310-010-0000 25-22-310-010-0000 25-22-311-001-0000 25-22-311-001-0000 25-22-311-001-0000 25-22-311-001-0000 25-22-311-001-0000 25-22-311-001-0000 25-22-311-001-0000 25-22-311-001-0000 25-22-311-001-0000 25-22-311-001-0000 25-22-311-001-0000 25-22-311-001-0000 25-22-311-001-0000 25-22-311-001-0000 25-22-311-001-0000 25-22-311-001-0000 25-22-311-001-0000 25-22-311-001-0000 25-21-115-017-0000 | 10120 S LAFAYETTE AVE 9424 S BURNSIDE AVE 10059 S MICHIGAN AVE 11038 S EDBROOKE AVE 23 E 111TH PL 12027 S MICHIGAN AVE 11310 S EDBROOKE AVE 11310 S EDBROOKE AVE 11310 S EDBROOKE AVE 11514 S MICHIGAN AVE 11716 S MICHIGAN AVE 11716 S MICHIGAN AVE 11808 S MICHIGAN AVE 11801 S MICHIGAN AVE 110500 S MARYLAND AVE 10546 S MARYLAND AVE 10546 S EDBROOKE AVE 10410 S CORLISS AVE 12256 S COTTAGE GROVE AVE 27 E 119TH ST 124 E 116TH ST 1201 E 116TH ST 1216 E EDBROOKE AVE 12544 S WALLACE ST 128 E 116TH ST 12264 S EDBROOKE AVE | Owned by City | RS-2 RS-3 C1-1 RT-4 B3-2 C1-1 RS-3 G1-1 B3-1 RS-3 B3-2 RS-3 RS-3 RS-3 RS-3 RS-3 RS-3 RS-3 RS-3 | 9 ROSELAND 9 WEST PULLMAN 9 PULLMAN 9 PULLMAN 9 PULLMAN 9 ROSELAND 9 PULLMAN 9 ROSELAND 9 ROSELAND 9 WEST PULLMAN | Unverified Verified Verified Verified Verified Unverified Unverified Unverified Unverified Unverified Unverified Unverified Unverified Unverified | 8/30/2005 - - 6/3/2002 - 2/5/2002 - 1/12/1995 - 12/3/2018 - |
| 25-03-433-008-0000 25-10-310-035-00000 25-12-101-008-00000 25-22-101-008-00000 25-22-101-008-00000 25-22-112-030-00000 25-22-312-00000000000000000000000000000000 | 10120 S LAFAYETTE AVE 9424 S BURNSIDE AVE 10059 S MICHIGAN AVE 11038 S EDBROOKE AVE 23 E 111TH PL 10207 S MICHIGAN AVE 11310 S EDBROOKE AVE 11310 S EDBROOKE AVE 11310 S EDBROOKE AVE 11624 S MICHIGAN AVE 11716 S MICHIGAN AVE 11801 S MICHIGAN AVE 11801 S MICHIGAN AVE 11801 S MICHIGAN AVE 11801 S MICHIGAN AVE 10505 S MARYLAND AVE 10545 S MARYLAND AVE 10545 S MARYLAND AVE 10415 S EDBROOKE AVE 10410 S CORLUSS AVE 12256 S COTTAGE GROVE AVE 27 E 119TH ST 124 E 116TH ST 11016 S EDBROOKE AVE 9309 S EVANS AVE 12544 S WALLACE ST 128 E 116TH ST 12048 S EDBROOKE AVE 10507 S STATE ST 13017 S EBBROOKE AVE | Owned by City | RS-2 RS-3 C1-1 RT-4 B3-2 C1-1 RS-3 C1-1 RS-3 B3-2 RM-5 RS-3 RS-3 RS-3 RS-3 RS-3 RS-3 RS-3 RS-3 | 9 ROSELAND 9 WEST PULLMAN 9 PULLMAN 9 PULLMAN 9 PULLMAN 9 PULLMAN 9 ROSELAND 9 PULLMAN 9 ROSELAND 9 WEST PULLMAN | Unverified | 8/30/2005 - - 6/3/2002 - 2/5/2002 - 1/12/1995 - 12/3/2018 - |
| 25-03-433-008-0000 25-10-310-035-0000 25-12-101-008-0000 25-22-101-008-0000 25-22-101-009-0000 25-22-101-009-0000 25-22-307-025-0000 25-22-307-025-0000 25-22-318-021-0000 25-22-318-021-0000 25-22-318-021-0000 25-14-102-048-0000 25-14-102-048-0000 25-15-212-048-0000 25-15-212-048-0000 25-27-200-010-0000 25-27-100-010-0000 25-27-100-012-0000 25-23-310-0000 25-23-310-01-0000 25-23-310-01-0000 25-23-310-01-0000 25-23-310-01-0000 25-23-310-01-0000 25-23-310-01-0000 25-23-310-01-0000 25-23-310-01-0000 25-23-310-01-0000 25-23-310-01-0000 25-23-310-01-0000 25-23-310-01-0000 25-23-310-01-0000 25-23-310-01-0000 25-23-310-01-0000 25-23-310-01-0000 25-23-310-01-0000 25-34-300-0000 25-34-300-0000 25-34-300-0000 25-34-300-0000 | 10120 S LAFAYETTE AVE 9424 S BUNNSIDE AVE 10039 S MICHIGAN AVE 11038 S EDBROOKE AVE 23 E 111TH PL 12207 S MICHIGAN AVE 11310 S EDBROOKE AVE 11310 S EDBROOKE AVE 11310 S EDBROOKE AVE 11716 S MICHIGAN AVE 11716 S MICHIGAN AVE 11716 S MICHIGAN AVE 11801 S MICHIGAN AVE 110500 S MARYLAND AVE 10505 S EDBROOKE AVE 10410 S CORUSS AVE 12256 S COTTAGE GROVE AVE 27 E 119TH ST 201 E 116TH ST 202 E 116TH ST 20309 S EVANS AVE 12544 S WALLACE ST 128E 1 116TH ST 2048 S EDBROOKE AVE 10507 S STATE ST 13017 S EBERNART AVE 13017 S EBERNART AVE | Owned by City | RS-2 RS-3 C1-1 RT-4 B3-2 C1-1 RS-3 G1-1 RS-3 B3-2 B3-2 RM-5 RS-3 RS-3 RS-3 RS-3 RS-3 RS-3 RS-3 RS-3 | 9 ROSELAND 9 WEST PULLMAN 9 WEST PULLMAN 9 WEST PULLMAN 9 WEST PULLMAN 9 PULLMAN 9 PULLMAN 9 PULLMAN 9 PULLMAN 9 ROSELAND 9 PULLMAN 9 RIVERDALE 9 WEST PULLMAN | Unverified Verified Verified Verified Verified Verified Verified Unverified | 8/30/2005 - - 6/3/2002 - 2/5/2002 - 1/12/1995 - 12/3/2018 - |
| 25-03-433-008-0000 25-10-310-035-0000 25-12-101-008-0000 25-22-101-008-0000 25-22-101-009-0000 25-22-112-030-0000 25-22-312-020-0000 25-22-312-020-0000 25-22-318-023-0000 25-22-318-023-0000 25-22-318-003-0000 25-13-100000 25-15-121-032-0000 25-15-121-032-0000 25-15-121-032-0000 25-15-121-032-0000 25-15-121-032-0000 25-15-121-032-0000 25-27-200-010-0000 25-27-200-010-0000 25-27-200-010-0000 25-27-200-010-0000 25-27-200-010-0000 25-27-100-010-0000 25-27-100-010-0000 25-27-118-010-0000 25-27-118-010-0000 25-28-319-080-0000 25-28-319-080-0000 25-27-115-017-0000 25-34-310-6019-0000 25-34-3106-019-00000 25-34-309-008-00000 25-34-309-008-00000 | 10120 S LAFAYETTE AVE 9424 S BURNSIDE AVE 10059 S MICHIGAN AVE 11038 S EDBROOKE AVE 23 E 111TH PL 12027 S MICHIGAN AVE 11310 S EDBROOKE AVE 11310 S EDBROOKE AVE 11310 S EDBROOKE AVE 11524 S MICHIGAN AVE 11716 S MICHIGAN AVE 11716 S MICHIGAN AVE 11808 S MICHIGAN AVE 11801 S MICHIGAN AVE 110500 S MARYLAND AVE 10540 S EDBROOKE AVE 10410 S CORLISS AVE 12256 S COTTAGE GROVE AVE 27 E 119TH ST 124 E 116TH ST 1201 E 116TH ST 1216 E 116TH ST 1201 E 116TH ST 1201 E 116TH ST 1201 E 116TH ST 12048 S EDBROOKE AVE 12543 S WALLACE ST 128 E 116TH ST 12048 S EDBROOKE AVE 10507 S STATE ST 13017 S EBERHART AVE 13551 S FOREST AVE 13551 S FOREST AVE | Owned by City | RS-2 RS-3 C1-1 RT-4 B3-2 C1-1 RS-3 G1-1 B3-1 RS-3 B3-2 RS-3 RS-3 RS-3 RS-3 RS-3 RS-3 RS-3 RS-3 | 9 ROSELAND 9 WEST PULLMAN 9 PULLMAN 9 PULLMAN 9 PULLMAN 9 PULLMAN 9 ROSELAND 9 PULLMAN 9 ROSELAND 9 WEST PULLMAN 9 ROSELAND 9 RIVERDALE 9 RIVERDALE | Unverified Verified Verified Verified Unverified | 8/30/2005 - - 6/3/2002 - 2/5/2002 - 1/12/1995 - 12/3/2018 - |
| 25-03-433-008-000 25-10-310-035-0000 25-10-310-035-0000 25-22-101-008-0000 25-22-101-008-0000 25-22-101-008-0000 25-22-112-030-0000 25-22-112-030-0000 25-22-312-020-0000 25-22-318-022-0000 25-22-318-021-0000 25-14-102-048-0000 25-14-102-048-0000 25-15-121-032-0000 25-15-212-048-0000 25-27-100-012-0000 25-27-100-012-0000 25-27-100-012-0000 25-27-100-012-0000 25-27-100-012-0000 25-27-100-012-0000 25-27-100-012-0000 25-27-100-012-0000 25-23-31-001-0000 25-23-31-001-0000 25-23-31-001-0000 25-23-31-001-0000 25-23-31-001-0000 25-23-31-001-0000 25-34-309-0000 25-34-309-00000 25-34-309-008-0000 25-34-309-008-0000 25-34-309-008-0000 25-34-309-008-0000 25-34-309-008-0000 25-34-309-008-0000 25-34-309-008-0000 25-34-309-008-0000 25-34-309-008-0000 25-34-309-008-0000 25-34-309-008-0000 | 10120 S LAFAYETTE AVE 9424 S BURNSIDE AVE 10059 S MICHIGAN AVE 11038 S EDBROOKE AVE 23 E 111TH PL 10207 S MICHIGAN AVE 11310 S EDBROOKE AVE 11310 S EDBROOKE AVE 11310 S EDBROOKE AVE 11304 S MICHIGAN AVE 11716 S MICHIGAN AVE 11808 S MICHIGAN AVE 11801 S MICHIGAN AVE 11800 S MARYLAND AVE 10500 S MARYLAND AVE 10540 S MARYLAND AVE 10540 S EDBROOKE AVE 10410 S CORLISS AVE 12256 S COTTAGE GROVE AVE 27 E 119TH ST 124 E 116TH ST 1201 E 116TH ST 11016 S EDBROOKE AVE 9309 S EVANS AVE 12544 S WALLACE ST 128 E 116TH ST 12048 S EDBROOKE AVE 10507 S STATE ST 13017 S EBERHART AVE 13551 S FOREST AVE 3356 E 136TH ST 11917 S MICHIGAN AVE | Owned by City | RS-2 RS-3 C1-1 RT-4 B3-2 C1-1 RS-3 B3-1 RS-3 RS-3 RS-3 RS-3 RS-3 RS-3 RS-3 RS-3 | 9 ROSELAND 9 WEST PULLMAN 9 PULLMAN 9 PULLMAN 9 PULLMAN 9 PULLMAN 9 ROSELAND 9 PULLMAN 9 ROSELAND 9 PULLMAN 9 WEST PULLMAN 9 ROSELAND 9 RIVERDALE 9 RIVERDALE 9 RIVERDALE | Unverified | 8/30/2005 - - 6/3/2002 - 2/5/2002 - 1/12/1995 - 12/3/2018 - |
| 25-03-433-008-000 25-10-310-035-0000 25-12-101-008-0000 25-22-101-008-0000 25-22-101-009-0000 25-22-101-009-0000 25-22-307-025-0000 25-22-307-025-0000 25-22-318-021-0000 25-22-318-021-0000 25-22-318-021-0000 25-14-102-048-0000 25-14-102-048-0000 25-15-121-048-0000 25-15-212-048-0000 25-23-310-0000 25-15-118-001-0000 25-23-10-0000 25-23-10-0000 25-23-10-0000 25-23-10-0000 25-23-10-00000 25-23-10-00000 25-23-10-00000 25-23-304-029-0000 25-23-304-029-0000 25-23-305-03-03-03-03-03-03-03-03-03-03-03-03-03- | 10120 S LAFAYETTE AVE 9424 S BURNSIDE AVE 10039 S MICHIGAN AVE 11038 S EDBROOKE AVE 23 E 111TH PL 12027 S MICHIGAN AVE 11310 S EDBROOKE AVE 11310 S EDBROOKE AVE 11310 S EDBROOKE AVE 11716 S MICHIGAN AVE 11716 S MICHIGAN AVE 11716 S MICHIGAN AVE 11808 S MICHIGAN AVE 11801 S MICHIGAN AVE 11801 S MICHIGAN AVE 11801 S MICHIGAN AVE 11801 S MICHIGAN AVE 10500 S MARYLAND AVE 10500 S MARYLAND AVE 10504 S MARYLAND AVE 10510 S EDBROOKE AVE 10410 S CORUSS AVE 12256 S COTTAGE GROVE AVE 27 E 119TH ST 1016 S EDBROOKE AVE 10309 S EVANS AVE 12544 S WALLACE ST 128 E 116TH ST 12048 S EDBROOKE AVE 10507 S STATE ST 13017 S EBERHART AVE 13361 S FOREST AVE 13361 S FOREST AVE 13361 S MICHIGAN AVE 11913 S MICHIGAN AVE | Owned by City | RS-2 RS-3 C1-1 RT-4 B3-2 C1-1 RS-3 G1-1 RS-3 B3-2 B3-2 RM-5 RS-3 RS-3 RS-3 RS-3 RS-3 RS-3 RS-3 RS-3 | 9 ROSELAND 9 WEST PULLMAN 9 WEST PULLMAN 9 WEST PULLMAN 9 WEST PULLMAN 9 PULLMAN 9 PULLMAN 9 PULLMAN 9 PULLMAN 9 ROSELAND 9 PULLMAN 9 RIVERDALE 9 WEST PULLMAN | Unverified Verified Verified Verified Verified Verified Verified Unverified | 8/30/2005 - - 6/3/2002 - 2/5/2002 - 1/12/1995 - 12/3/2018 - |
| 25-03-433-008-000 25-10-310-035-0000 25-10-310-035-0000 25-22-101-008-0000 25-22-101-008-0000 25-22-101-008-0000 25-22-112-030-0000 25-22-112-030-0000 25-22-312-020-0000 25-22-318-022-0000 25-22-318-021-0000 25-14-102-048-0000 25-14-102-048-0000 25-15-121-032-0000 25-15-212-048-0000 25-27-100-012-0000 25-27-100-012-0000 25-27-100-012-0000 25-27-100-012-0000 25-27-100-012-0000 25-27-100-012-0000 25-27-100-012-0000 25-27-100-012-0000 25-23-31-001-0000 25-23-31-001-0000 25-23-31-001-0000 25-23-31-001-0000 25-23-31-001-0000 25-23-31-001-0000 25-34-309-0000 25-34-309-00000 25-34-309-008-0000 25-34-309-008-0000 25-34-309-008-0000 25-34-309-008-0000 25-34-309-008-0000 25-34-309-008-0000 25-34-309-008-0000 25-34-309-008-0000 25-34-309-008-0000 25-34-309-008-0000 25-34-309-008-0000 | 10120 S LAFAYETTE AVE 9424 S BURNSIDE AVE 10059 S MICHIGAN AVE 11038 S EDBROOKE AVE 23 E 111TH PL 10207 S MICHIGAN AVE 11310 S EDBROOKE AVE 11310 S EDBROOKE AVE 11310 S EDBROOKE AVE 11304 S MICHIGAN AVE 11716 S MICHIGAN AVE 11808 S MICHIGAN AVE 11801 S MICHIGAN AVE 11800 S MARYLAND AVE 10500 S MARYLAND AVE 10540 S MARYLAND AVE 10540 S EDBROOKE AVE 10410 S CORLISS AVE 12256 S COTTAGE GROVE AVE 27 E 119TH ST 124 E 116TH ST 1201 E 116TH ST 11016 S EDBROOKE AVE 9309 S EVANS AVE 12544 S WALLACE ST 128 E 116TH ST 12048 S EDBROOKE AVE 10507 S STATE ST 13017 S EBERHART AVE 13551 S FOREST AVE 3356 E 136TH ST 11917 S MICHIGAN AVE | Owned by City | RS-2 RS-3 C1-1 RT-4 B3-2 C1-1 RS-3 B3-1 RS-3 RS-3 RS-3 RS-3 RS-3 RS-3 RS-3 RS-3 | 9 ROSELAND 9 WEST PULLMAN 9 PULLMAN 9 PULLMAN 9 PULLMAN 9 PULLMAN 9 ROSELAND 9 PULLMAN 9 ROSELAND 9 PULLMAN 9 WEST PULLMAN 9 ROSELAND 9 RIVERDALE 9 RIVERDALE 9 RIVERDALE | Unverified | 8/30/2005 - - 6/3/2002 - 2/5/2002 - 1/12/1995 - 12/3/2018 - |
| 25-03-433-008-000 25-10-310-035-0000 25-12-101-008-0000 25-22-101-008-0000 25-22-101-009-0000 25-22-101-009-0000 25-22-307-025-0000 25-22-307-025-0000 25-22-318-021-0000 25-22-318-021-0000 25-22-318-021-0000 25-14-102-048-0000 25-14-102-048-0000 25-15-121-048-0000 25-15-212-048-0000 25-23-310-0000 25-15-118-001-0000 25-23-10-0000 25-23-10-0000 25-23-10-0000 25-23-10-0000 25-23-10-00000 25-23-10-00000 25-23-10-00000 25-23-304-029-0000 25-23-304-029-0000 25-23-305-03-03-03-03-03-03-03-03-03-03-03-03-03- | 10120 S LAFAYETTE AVE 9424 S BURNSIDE AVE 10039 S MICHIGAN AVE 11038 S EDBROOKE AVE 23 E 111TH PL 12027 S MICHIGAN AVE 11310 S EDBROOKE AVE 11310 S EDBROOKE AVE 11310 S EDBROOKE AVE 11716 S MICHIGAN AVE 11716 S MICHIGAN AVE 11716 S MICHIGAN AVE 11808 S MICHIGAN AVE 11801 S MICHIGAN AVE 11801 S MICHIGAN AVE 11801 S MICHIGAN AVE 11801 S MICHIGAN AVE 10500 S MARYLAND AVE 10500 S MARYLAND AVE 10504 S MARYLAND AVE 10510 S EDBROOKE AVE 10410 S CORUSS AVE 12256 S COTTAGE GROVE AVE 27 E 119TH ST 1016 S EDBROOKE AVE 10309 S EVANS AVE 12544 S WALLACE ST 128 E 116TH ST 12048 S EDBROOKE AVE 10507 S STATE ST 13017 S EBERHART AVE 13361 S FOREST AVE 13361 S FOREST AVE 13361 S MICHIGAN AVE 11913 S MICHIGAN AVE | Owned by City | RS-2 RS-3 C1-1 RT-4 B3-2 C1-1 RS-3 G1-1 RS-3 B3-2 B3-2 RM-5 RS-3 RS-3 RS-3 RS-3 RS-3 RS-3 RS-3 RS-3 | 9 ROSELAND 9 WEST PULLMAN 9 WEST PULLMAN 9 WEST PULLMAN 9 WEST PULLMAN 9 PULLMAN 9 PULLMAN 9 PULLMAN 9 PULLMAN 9 ROSELAND 9 PULLMAN 9 RIVERDALE 9 WEST PULLMAN | Unverified Verified Verified Verified Verified Verified Verified Unverified | 8/30/2005 - - 6/3/2002 - 2/5/2002 - 1/12/1995 - 12/3/2018 - |
| 25-03-433-008-0000 25-10-310-035-0000 25-12-101-008-0000 25-22-101-008-0000 25-22-101-009-0000 25-22-112-030-0000 25-22-112-030-0000 25-22-312-020-0000 25-22-318-023-0000 25-22-318-023-0000 25-22-318-003-0000 25-13-100000 25-13-112-029-0000 25-15-121-032-0000 25-15-121-032-0000 25-15-121-032-0000 25-15-121-032-0000 25-15-121-032-0000 25-15-121-032-0000 25-27-200-010-0000 25-27-200-010-0000 25-27-200-010-0000 25-23-319-080-0000 25-23-319-080-0000 25-23-319-080-0000 25-23-319-080-0000 25-23-319-080-0000 25-23-319-080-0000 25-23-319-080-0000 25-23-319-080-0000 25-34-309-008-0000 25-34-309-008-0000 25-34-309-008-0000 25-34-309-010-0000 25-34-309-010-0000 25-27-101-009-0000 25-27-101-009-0000 25-27-101-009-0000 25-27-101-009-0000 25-27-101-009-0000 25-27-101-009-0000 | 10120 S LAFAYETTE AVE 9424 S BURNISIDE AVE 10059 S MICHIGAN AVE 11038 S EDBROOKE AVE 23 E 111TH PL 12027 S MICHIGAN AVE 11310 S EDBROOKE AVE 11310 S EDBROOKE AVE 11310 S EDBROOKE AVE 11310 S MICHIGAN AVE 11716 S MICHIGAN AVE 11716 S MICHIGAN AVE 11808 S MICHIGAN AVE 11801 S CORLISS AVE 10540 S EDBROOKE AVE 10410 S CORLISS AVE 12256 S COTTAGE GROVE AVE 27 E 119TH ST 124 E 116TH ST 1201 E 116TH ST 1204 S EDBROOKE AVE 12543 S WALLACE ST 128 E 116TH ST 1291 S TATE ST 13017 S EBERHART AVE 13551 S FOREST AVE 13551 S FOREST AVE 1361 S MICHIGAN AVE 11919 S MICHIGAN AVE 11915 S MICHIGAN AVE | Owned by City | RS-2 RS-3 C1-1 RT-4 B3-2 C1-1 RS-3 G1-1 B3-1 RS-3 B3-2 RS-3 RS-3 RS-3 RS-3 RS-3 RS-3 RS-3 RS-3 | 9 ROSELAND 9 WEST PULLMAN 9 PULLMAN 9 PULLMAN 9 PULLMAN 9 PULLMAN 9 ROSELAND 9 PULLMAN 9 ROSELAND 9 PULLMAN 9 WEST PULLMAN 9 ROSELAND 9 RIVERDALE 9 RIVERDALE 9 RIVERDALE 9 RIVERDALE 9 RIVERDALE | Unverified Verified Verified Verified Unverified | 8/30/2005 - - 6/3/2002 - 2/5/2002 - 1/12/1995 - 12/3/2018 - |
| 25-03-433-008-0000 25-10-310-035-0000 25-12-101-008-0000 25-22-101-009-0000 25-22-101-009-0000 25-22-112-030-0000 25-22-112-030-0000 25-22-312-0010000 25-22-312-020-0000 25-22-312-020-0000 25-22-312-020-0000 25-12-312-020-0000 25-13-102-03000 25-13-102-03000 25-13-1001-0000 25-13-121-032-0000 25-13-121-032-0000 25-13-121-032-0000 25-13-121-032-0000 25-13-130-0000 25-13-130-0000 25-13-130-0000 25-13-130-0000 25-13-130-0000 25-13-130-0000 25-13-130-0000 25-13-130-0000 25-13-130-0000 25-13-130-0000 25-13-130-0000 25-13-130-0000 25-13-130-0000 25-13-130-0000 25-13-130-00000 25-13-130-00000 25-13-130-00000 25-13-130-00000 25-13-130-00000 25-13-130-000000 25-13-130-00000000 25-13-130-0000000000000000000000000000000 | 10120 S LAFAYETTE AVE 9424 S BURNSIDE AVE 10039 S MICHIGAN AVE 11038 S EDBROOKE AVE 23 E 111TH PL 12027 S MICHIGAN AVE 11310 S EDBROOKE AVE 11310 S EDBROOKE AVE 11310 S EDBROOKE AVE 11310 S EDBROOKE AVE 11310 S MICHIGAN AVE 11716 S MICHIGAN AVE 11716 S MICHIGAN AVE 11808 S MICHIGAN AVE 11801 S MICHIGAN AVE 11801 S MICHIGAN AVE 11801 S MICHIGAN AVE 11801 S MICHIGAN AVE 10500 S MARYLAND AVE 10504 S EDBROOKE AVE 10410 S CORUSS AVE 12256 S COTTAGE GROVE AVE 27 E 119TH ST 1016 S EDBROOKE AVE 10309 S EVANS AVE 12544 S WALLACE ST 128 E 116TH ST 12048 S EDBROOKE AVE 10507 S STATE ST 13017 S EBERHART AVE 13361 S EDBROOKE AVE 13017 S EBERHART AVE 13365 I S FOREST AVE 13365 S MICHIGAN AVE 11835 S MICHIGAN AVE 11835 S MICHIGAN AVE 11835 S MICHIGAN AVE 11835 S MICHIGAN AVE | Owned by City | RS-2 RS-3 C1-1 RT-4 B3-2 C1-1 RS-3 G1-1 RS-3 B3-2 B3-2 RM-5 RS-3 RS-3 RS-3 RS-3 RS-3 RS-3 RS-3 RS-3 | 9 ROSELAND 9 WEST PULLMAN 9 WEST PULLMAN 9 WEST PULLMAN 9 WEST PULLMAN 9 PULLMAN 9 PULLMAN 9 PULLMAN 9 PULLMAN 9 RIVERDALE 9 WEST PULLMAN | Unverified Verified Verified Verified Verified Verified Unverified | 8/30/2005 - - 6/3/2002 - 2/5/2002 - 1/12/1995 - 12/3/2018 - |
| 25-03-433-008-0000 25-10-310-035-00000 25-12-101-008-00000 25-22-101-008-00000 25-22-101-009-00000 25-22-112-030-00000 25-22-312-020-00000 25-22-312-020-00000 25-22-318-023-00000 25-22-318-023-00000 25-13-102-00000000000000000000000000000000 | 10120 S LAFAYETTE AVE 9424 S BURNISIDE AVE 10059 S MICHIGAN AVE 11038 S EDBROOKE AVE 23 E 111TH PL 10207 S MICHIGAN AVE 11310 S EDBROOKE AVE 11310 S EDBROOKE AVE 11310 S EDBROOKE AVE 11310 S EDBROOKE AVE 11716 S MICHIGAN AVE 11716 S MICHIGAN AVE 11716 S MICHIGAN AVE 11800 S MICHIGAN AVE 11800 S MICHIGAN AVE 11800 S MICHIGAN AVE 11800 S MARYLAND AVE 10505 S EDBROOKE AVE 10410 S CORLISS AVE 10410 S CORLISS AVE 12256 S COTTAGE GROVE AVE 27 E 119TH ST 124 E 116TH ST 1201 E 116TH ST 1216 S EDBROOKE AVE 9309 S EVANS AVE 12544 S WALLACE ST 128 E 116TH ST 12048 S EDBROOKE AVE 3355 I S FOREST AVE 3356 E 136TH ST 11917 S MICHIGAN AVE 11835 S MICHIGAN AVE | Owned by City | RS-2 RS-3 C1-1 RT-4 B3-2 C1-1 RS-3 G1-1 RS-3 B3-2 RS-3 RS-3 RS-3 RS-3 RS-3 RS-3 RS-3 RS-3 | 9 ROSELAND 9 WEST PULLMAN 9 PULLMAN 9 PULLMAN 9 PULLMAN 9 PULLMAN 9 ROSELAND 9 PULLMAN 9 WEST PULLMAN 9 ROSELAND 9 RIVERDALE 9 RIVERDALE 9 RIVERDALE 9 RIVERDALE 9 RIVERDALE 9 WEST PULLMAN | Unverified Verified Verified Verified Unverified | 8/30/2005 - - 6/3/2002 - 2/5/2002 - 1/12/1995 - 12/3/2018 - |
| 25-03-433-008-000 25-10-310-035-0000 25-12-101-008-0000 25-22-101-008-0000 25-22-101-008-0000 25-22-101-008-0000 25-22-112-030-0000 25-22-312-0000 25-22-312-0000 25-22-318-002-0000 25-22-318-002-0000 25-138-002-0000 25-12-102-048-0000 25-138-002-0000 25-138-002-0000 25-138-002-0000 25-138-002-0000 25-138-002-0000 25-138-002-0000 25-138-002-0000 25-13-100-0000 25-22-310-001-0000 25-22-310-001-0000 25-22-311-001-0000 25-22-311-001-0000 25-22-311-001-0000 25-23-310-0000 25-23-310-0000 25-23-310-0000 25-23-310-0000 25-23-310-0000 25-23-310-0000 25-23-310-0000 25-34-309-008-0000 25-34-309-008-0000 25-34-309-008-0000 25-34-309-008-0000 25-22-310-00000 25-22-310-00000 25-22-310-00000 25-22-310-0000000 25-22-310-00000 25-22-310-000000 25-22-310-000000 25-22-321-008-0000 25-23-31-201-00000 25-23-31-201-00000 25-15-310-10-00000 25-15-310-10-00000 25-15-310-10-00000 25-15-310-10-00000 25-15-310-10-00000 | 10120 S LAFAYETTE AVE 9424 S BUNNSIDE AVE 10039 S MICHIGAN AVE 11038 S EDBROOKE AVE 23 E 111TH PL 12207 S MICHIGAN AVE 11310 S EDBROOKE AVE 11310 S MICHIGAN AVE 11310 S MICHIGAN AVE 11310 S MICHIGAN AVE 11300 S MARYLAND AVE 10500 S MARYLAND AVE 10500 S MARYLAND AVE 10540 S EDBROOKE AVE 10410 S CORLISS AVE 12256 S COTTAGE GROVE AVE 27 E 119TH ST 201 E 116TH ST 201 E 116TH ST 201 E 116TH ST 11016 S EDBROOKE AVE 10307 S EVANS AVE 12545 S WALLACE ST 128 E 116TH ST 12048 S EDBROOKE AVE 10507 S STATE ST 120148 S EDBROOKE AVE 13017 S EBBRHART AVE 13551 S FOREST AVE 336 E 136TH ST 11917 S MICHIGAN AVE 11919 S MICHIGAN AVE 11835 S MICHIGAN AVE 11835 S MICHIGAN AVE 11835 S EDBROOKE AVE | Owned by City | RS-2 RS-3 C1-1 RT-4 B3-2 C1-1 RS-3 G1-1 RS-3 B3-2 B3-2 B3-2 B3-2 RM-5 RS-3 RS-3 RS-3 RS-3 RS-3 RS-3 RS-3 RS-3 | 9 ROSELAND 9 WEST PULLMAN 9 WEST PULLMAN 9 WEST PULLMAN 9 WEST PULLMAN 9 PULLMAN 9 PULLMAN 9 PULLMAN 9 PULLMAN 9 RUSELAND 9 PULLMAN 9 ROSELAND 9 RIVERDALE | Unverified | 8/30/2005 - - 6/3/2002 - 2/5/2002 - 1/12/1995 - 12/3/2018 - |
| 25-03-433-008-0000 25-10-310-035-0000 25-12-101-008-0000 25-22-101-009-0000 25-22-101-009-0000 25-22-312-0000 25-22-312-0000 25-22-312-0000 25-22-312-00000 25-22-312-0010000 25-22-312-0010000 25-12-313-0010000 25-13-110-0000 25-13-110-0000 25-15-121-032-0000 25-15-121-032-0000 25-15-121-032-0000 25-15-121-032-0000 25-15-121-032-0000 25-15-121-032-0000 25-15-131-001-0000 25-22-311-001-0000 25-22-311-001-0000 25-23-310-0000 25-23-310-0000 25-23-310-0000 25-23-310-00000 25-23-310-00000 25-23-310-00000 25-23-31-001-0000 25-23-31-001-0000 25-23-31-001-0000 25-23-31-001-0000 25-23-31-001-0000 25-23-31-001-0000 25-23-31-001-0000 25-23-31-001-0000 25-23-31-001-0000 25-23-31-001-0000 25-23-31-001-0000 25-23-31-001-0000 25-23-31-001-0000 25-23-31-001-0000 25-23-31-001-0000 25-23-31-001-0000 25-31-31-01-0000 25-31-31-01-0000 25-15-31-01-0000 25-15-31-01-0000 | 10120 S LAFAYETTE AVE 9424 S BURNSIDE AVE 10039 S MICHIGAN AVE 11038 S EDBROOKE AVE 23 E 111TH PL 12027 S MICHIGAN AVE 11310 S EDBROOKE AVE 11310 S EDBROOKE AVE 11310 S EDBROOKE AVE 11310 S EDBROOKE AVE 11310 S MICHIGAN AVE 11310 S MICHIGAN AVE 11310 S MICHIGAN AVE 11301 S MICHIGAN AVE 11801 S MICHIGAN AVE 11801 S MICHIGAN AVE 11801 S MICHIGAN AVE 11801 S MICHIGAN AVE 10500 S MARYLAND AVE 10505 S EDBROOKE AVE 10410 S CORUSS AVE 12256 S COTTAGE GROVE AVE 27 E 119TH ST 1016 S EDBROOKE AVE 10501 S EDBROOKE AVE 10502 S STATE ST 11015 S EDBROOKE AVE 10507 S STATE ST 13017 S EBERHART AVE 13551 S FOREST AVE 13651 S FOREST AVE 13651 S MICHIGAN AVE 11835 S MICHIGAN AVE 11837 S EDBROOKE AVE | Owned by City | RS-2 RS-3 C1-1 RT-4 B3-2 C1-1 RS-3 G1-1 RS-3 B3-2 B3-2 RM-5 RS-3 RS-3 RS-3 RS-3 RS-3 RS-3 RS-3 RS-3 | 9 ROSELAND 9 WEST PULLMAN 9 WEST PULLMAN 9 WEST PULLMAN 9 WEST PULLMAN 9 PULLMAN 9 PULLMAN 9 PULLMAN 9 ROSELAND 9 PULLMAN 9 RIVERDALE 9 WEST PULLMAN 9 ROSELAND 9 ROSELAND | Unverified Verified Verified Verified Verified Unverified | 8/30/2005 - - 6/3/2002 - 2/5/2002 - 1/12/1995 - 12/3/2018 - |
| 25-03-433-008-0000 25-10-310-035-0000 25-12-101-008-0000 25-22-101-008-0000 25-22-101-009-0000 25-22-112-030-0000 25-22-312-020-0000 25-22-312-020-0000 25-22-318-023-0000 25-22-318-023-0000 25-138-023-0000 25-138-023-0000 25-138-023-0000 25-15-121-032-0000 25-15-121-032-0000 25-15-121-032-0000 25-15-212-048-0000 25-15-212-048-0000 25-15-212-048-0000 25-22-310-010-0000 25-22-310-010-0000 25-22-310-010-0000 25-22-310-010-0000 25-22-310-010-0000 25-23-34-300-0000 25-23-34-300-0000 25-23-34-300-0000 25-34-300-0000 25-34-300-0000 25-34-300-0000 25-34-3100-0000 25-34-3100-00000 25-34-3100-00000 25-34-3100-00000 25-34-3100-00000 25-34-310-00000 25-34-310-00000 25-34-310-00000 25-34-310-00000 25-34-310-00000 25-34-310-00000 25-31-310-00000 25-31-310-00000 25-31-310-00000 25-31-310-00000 25-31-310-00000 25-31-310-00000 25-31-32-011-00000 25-31-32-011-00000 25-31-32-011-00000 25-31-32-011-00000 25-31-32-011-00000 | 10120 S LAFAYETTE AVE 9424 S BURNISIDE AVE 10059 S MICHIGAN AVE 11038 S EDBROOKE AVE 23 E 111TH PL 10207 S MICHIGAN AVE 11310 S EDBROOKE AVE 11310 S EDBROOKE AVE 11310 S EDBROOKE AVE 11310 S EDBROOKE AVE 11716 S MICHIGAN AVE 11716 S MICHIGAN AVE 11716 S MICHIGAN AVE 11800 S MICHIGAN AVE 11800 S MICHIGAN AVE 11800 S MICHIGAN AVE 11800 S MARYLAND AVE 10505 S MARYLAND AVE 10505 S EDBROOKE AVE 10410 S CORLISS AVE 12256 S COTTAGE GROVE AVE 27 E 119TH ST 124 E 116TH ST 1201 E 116TH ST 1201 E 116TH ST 1201 E 116TH ST 12048 S EDBROOKE AVE 9309 S EVANS AVE 12544 S WALLACE ST 128 E 116TH ST 1291 S FOREST AVE 3355 I S FOREST AVE 3351 S FOREST AVE 3355 I S FOREST AVE 13835 S MICHIGAN AVE 11833 S MICHIGAN AVE 118335 S MICHIGAN AVE 118335 S MICHIGAN AVE 11037 S MICHIGAN AVE | Owned by City | RS-2 RS-3 C1-1 RT-4 B3-2 C1-1 RS-3 G1-1 RS-3 B3-2 RS-3 RS-3 RS-3 RS-3 RS-3 RS-3 RS-3 RS-3 | 9 ROSELAND 9 WEST PULLMAN 9 PULLMAN 9 PULLMAN 9 PULLMAN 9 PULLMAN 9 PULLMAN 9 ROSELAND 9 PULLMAN 9 WEST PULLMAN 9 ROSELAND 9 ROSELAND 9 ROSELAND | Unverified Verified Verified Unverified | 8/30/2005 - - 6/3/2002 - 2/5/2002 - 1/12/1995 - 12/3/2018 - |
| 25-03-433-008-0000 25-10-310-035-0000 25-12-101-008-0000 25-22-101-008-0000 25-22-101-008-0000 25-22-101-008-0000 25-22-112-030-0000 25-22-312-008-0000 25-22-312-008-0000 25-22-318-002-0000 25-22-318-002-0000 25-138-002-0000 25-138-002-0000 25-138-002-0000 25-138-002-0000 25-138-002-0000 25-138-002-0000 25-138-002-0000 25-15-121-032-0000 25-15-121-032-0000 25-27-100-012-0000 25-27-100-012-0000 25-22-314-002-0000 25-22-314-002-0000 25-23-31-001-0000 25-23-31-001-0000 25-23-31-001-0000 25-23-31-001-0000 25-34-310-0000 25-34-310-0000 25-34-310-0000 25-34-310-0000 25-34-310-0000 25-34-310-0000 25-34-310-0000 25-34-310-0000 25-34-310-0000 25-34-310-0000 25-34-310-0000 25-34-310-0000 25-34-310-00000 25-34-310-0000 25-34-310-0000 25-34-310-0000 25-35-32-011-00000 25-15-332-011-0000 25-15-332-011-0000 25-15-332-011-0000 25-15-332-011-0000 25-15-332-011-0000 25-15-332-011-0000 | 10120 S LAFAYETTE AVE 9424 S BUNNSIDE AVE 10039 S MICHIGAN AVE 11038 S EDBROOKE AVE 23 E 111TH PL 12207 S MICHIGAN AVE 11310 S EDBROOKE AVE 11310 S EDBROOKE AVE 11310 S EDBROOKE AVE 11524 S MICHIGAN AVE 11716 S MICHIGAN AVE 11716 S MICHIGAN AVE 11716 S MICHIGAN AVE 11801 S MICHIGAN AVE 11801 S MICHIGAN AVE 11801 S MICHIGAN AVE 11801 S MICHIGAN AVE 10500 S MARYLAND AVE 10504 S MARYLAND AVE 10504 S MARYLAND AVE 10516 S COTTAGE GROVE AVE 127 E 119TH ST 1016 S EDBROOKE AVE 10410 S CORUSS AVE 12545 S COTTAGE GROVE AVE 27 E 119TH ST 201 E 116TH ST 1016 S EDBROOKE AVE 10307 S EBRRAPT AVE 1351 S FOREST AVE 13617 S S TICHIGAN AVE 11917 S MICHIGAN AVE 11917 S MICHIGAN AVE 11919 S MICHIGAN AVE 11913 S MICHIGAN AVE 11933 S EDBROOKE AVE 10397 S EDBROOKE AVE 10397 S EDBROOKE AVE 110397 S EDBROOKE AVE | Owned by City | RS-2 RS-3 C1-1 RT-4 B3-2 C1-1 RS-3 G1-1 RS-3 B3-2 B3-2 B3-2 B3-2 RS-3 RS-3 RS-3 RS-3 RS-3 RS-3 RS-3 RS-3 | 9 ROSELAND 9 WEST PULLMAN 9 WEST PULLMAN 9 WEST PULLMAN 9 WEST PULLMAN 9 PULLMAN 9 PULLMAN 9 PULLMAN 9 RUSELAND 9 PULLMAN 9 RUSELAND 9 PULLMAN 9 RUSELAND 9 RUSERDALE 9 WEST PULLMAN 9 WEST PULMAN 9 WEST PULLMAN 9 WES | Unverified | 8/30/2005 - - 6/3/2002 - 2/5/2002 - 1/12/1995 - 12/3/2018 - |
| 25-03-433-008-0000 25-10-310-035-0000 25-12-101-008-0000 25-22-101-008-0000 25-22-101-009-0000 25-22-112-030-0000 25-22-312-020-0000 25-22-312-020-0000 25-22-318-023-0000 25-22-318-023-0000 25-138-023-0000 25-138-023-0000 25-138-023-0000 25-15-121-032-0000 25-15-121-032-0000 25-15-121-032-0000 25-15-212-048-0000 25-15-212-048-0000 25-15-212-048-0000 25-22-310-010-0000 25-22-310-010-0000 25-22-310-010-0000 25-22-310-010-0000 25-22-310-010-0000 25-23-34-300-0000 25-23-34-300-0000 25-23-34-300-0000 25-34-300-0000 25-34-300-0000 25-34-300-0000 25-34-300-0000 25-34-300-0000 25-34-310-010-0000 25-34-310-010-0000 25-34-310-010-0000 25-34-310-010-0000 25-34-310-010-0000 25-34-310-010-0000 25-34-310-010-0000 25-34-310-010-0000 25-34-310-010-0000 25-31-310-010-0000 25-31-310-010-0000 25-31-310-010-0000 25-15-313-012-0000 25-15-320-015-0000 25-15-320-015-0000 25-15-322-010-0000 | 10120 S LAFAYETTE AVE 9424 S BURNISIDE AVE 10059 S MICHIGAN AVE 11038 S EDBROOKE AVE 23 E 111TH PL 10207 S MICHIGAN AVE 11310 S EDBROOKE AVE 11310 S EDBROOKE AVE 11310 S EDBROOKE AVE 11310 S EDBROOKE AVE 11716 S MICHIGAN AVE 11716 S MICHIGAN AVE 11716 S MICHIGAN AVE 11800 S MICHIGAN AVE 11800 S MICHIGAN AVE 11800 S MICHIGAN AVE 11800 S MARYLAND AVE 10505 S MARYLAND AVE 10505 S EDBROOKE AVE 10410 S CORLISS AVE 12256 S COTTAGE GROVE AVE 27 E 119TH ST 124 E 116TH ST 1201 E 116TH ST 1201 E 116TH ST 1201 E 116TH ST 12048 S EDBROOKE AVE 9309 S EVANS AVE 12544 S WALLACE ST 128 E 116TH ST 1291 S FOREST AVE 3355 I S FOREST AVE 3351 S FOREST AVE 3355 I S FOREST AVE 13835 S MICHIGAN AVE 11833 S MICHIGAN AVE 118335 S MICHIGAN AVE 118335 S MICHIGAN AVE 11037 S MICHIGAN AVE | Owned by City | RS-2 RS-3 C1-1 RT-4 B3-2 C1-1 RS-3 G1-1 RS-3 B3-2 RS-3 RS-3 RS-3 RS-3 RS-3 RS-3 RS-3 RS-3 | 9 ROSELAND 9 WEST PULLMAN 9 PULLMAN 9 PULLMAN 9 PULLMAN 9 PULLMAN 9 PULLMAN 9 ROSELAND 9 PULLMAN 9 WEST PULLMAN 9 ROSELAND 9 ROSELAND 9 ROSELAND | Unverified Verified Verified Unverified | 8/30/2005 - - 6/3/2002 - 2/5/2002 - 1/12/1995 - 12/3/2018 - |
| 25-03-433-008-0000 25-10-310-035-0000 25-12-101-008-0000 25-22-101-008-0000 25-22-101-008-0000 25-22-101-008-0000 25-22-112-030-0000 25-22-312-0000 25-22-312-0000 25-22-312-0000 25-22-318-002-0000 25-12-318-002-0000 25-138-002-0000 25-138-002-0000 25-12-100-0000 25-138-002-0000 25-138-002-0000 25-15-121-032-0000 25-13-1002-0000 25-15-121-032-0000 25-27-100-012-0000 25-22-314-002-0000 25-22-314-002-0000 25-22-314-002-0000 25-22-314-002-0000 25-22-314-002-0000 25-22-314-002-0000 25-22-314-002-0000 25-22-314-002-0000 25-22-314-002-0000 25-22-314-002-0000 25-34-106-019-0000 25-34-106-019-0000 25-34-106-019-0000 25-22-311-001-0000 25-22-311-001-0000 25-34-108-0000 25-34-108-0000 25-34-108-0000 25-34-108-0000 25-34-309-019-0000 25-34-319-010-0000 25-34-319-010-0000 25-34-319-010-0000 25-35-32-011-0000 25-15-322-011-0000 25-15-322-011-0000 25-15-322-011-0000 25-15-322-011-0000 | 10120 S LAFAYETTE AVE 9424 S BUNNSIDE AVE 10039 S MICHIGAN AVE 11038 S EDBROOKE AVE 23 E 111TH PL 12207 S MICHIGAN AVE 11310 S EDBROOKE AVE 11310 S EDBROOKE AVE 11310 S EDBROOKE AVE 11524 S MICHIGAN AVE 11716 S MICHIGAN AVE 11716 S MICHIGAN AVE 11716 S MICHIGAN AVE 11801 S MICHIGAN AVE 11801 S MICHIGAN AVE 11801 S MICHIGAN AVE 11801 S MICHIGAN AVE 10500 S MARYLAND AVE 10504 S MARYLAND AVE 10504 S MARYLAND AVE 10516 S COTTAGE GROVE AVE 127 E 119TH ST 1016 S EDBROOKE AVE 10410 S CORUSS AVE 12545 S COTTAGE GROVE AVE 27 E 119TH ST 201 E 116TH ST 1016 S EDBROOKE AVE 10307 S EBRRAPT AVE 1351 S FOREST AVE 13617 S S TICHIGAN AVE 11917 S MICHIGAN AVE 11917 S MICHIGAN AVE 11919 S MICHIGAN AVE 11913 S MICHIGAN AVE 11933 S EDBROOKE AVE 10397 S EDBROOKE AVE 10397 S EDBROOKE AVE 110397 S EDBROOKE AVE | Owned by City | RS-2 RS-3 C1-1 RT-4 B3-2 C1-1 RS-3 G1-1 RS-3 B3-2 B3-2 B3-2 B3-2 RS-3 RS-3 RS-3 RS-3 RS-3 RS-3 RS-3 RS-3 | 9 ROSELAND 9 WEST PULLMAN 9 WEST PULLMAN 9 WEST PULLMAN 9 WEST PULLMAN 9 PULLMAN 9 PULLMAN 9 PULLMAN 9 RUSELAND 9 PULLMAN 9 RUSELAND 9 PULLMAN 9 RUSELAND 9 RUSERDALE 9 WEST PULLMAN 9 WEST PULMAN 9 WEST PULLMAN 9 WES | Unverified | 8/30/2005 - - 6/3/2002 - 2/5/2002 - 1/12/1995 - 12/3/2018 - |

| 25-10-324-007-0000 | 10217 S MICHIGAN AVE | Owned by City | - | C1-1 | 9 ROSELAND | Unverified | - |
|--------------------|---------------------------|-----------------------------|---|--------------|----------------------|--------------------|-------------|
| 25-10-324-036-0000 | 122 E 103RD ST | Owned by City | - | B3-2 | 9 ROSELAND | Unverified | - |
| 26-06-506-013-0000 | 77 E 93RD ST | Owned by City | - | RS-2 | 9 ROSELAND | Unverified | |
| 25-22-309-020-0000 | 11722 S MICHIGAN AVE | | - | B3-1 | 9 WEST PULLMAN | Unverified | |
| 25-22-310-003-0000 | 11709 S MICHIGAN AVE | Owned by City | _ | B3-1 | 9 WEST PULLMAN | Unverified | _ |
| 25-15-121-023-0000 | 10561 S EDBROOKE AVE | Owned by City | _ | RS-3 | 9 ROSELAND | Unverified | |
| 25-22-318-024-0000 | 11810 S MICHIGAN AVE | | | B3-2 | 9 WEST PULLMAN | Unverified | |
| | | Owned by City | - | | | | - |
| 25-14-101-043-0000 | 10428 S MARYLAND AVE | Owned by City | - | RS-3 | 9 PULLMAN | Unverified | - |
| 25-14-102-047-0000 | 10544 S MARYLAND AVE | Owned by City | - | RS-3 | 9 PULLMAN | Unverified | - |
| 25-15-212-006-0000 | 10415 S COTTAGE GROVE AVE | Owned by City | - | RS-2 | 9 PULLMAN | Unverified | - |
| 25-35-100-016-0000 | 1108 E 133RD ST | Owned by City | - | RS-3 | 9 RIVERDALE | Unverified | - |
| 25-34-115-031-0000 | 13338 S RIVERDALE AVE | Owned by City | - | RS-3 | 9 RIVERDALE | Unverified | - |
| 25-22-319-007-0000 | 11819 S MICHIGAN AVE | Owned by City | - | B3-2 | 9 WEST PULLMAN | Partially Verified | 3/26/1991 - |
| 25-15-309-024-0000 | 10828 S MICHIGAN AVE | Owned by City | - | B3-2 | 9 ROSELAND | Verified | 4/19/2005 - |
| 25-27-200-012-0000 | 12534 S COTTAGE GROVE AVE | Owned by City | _ | M3-3 | 9 RIVERDALE | Verified | 4/20/2007 - |
| 25-22-304-027-0000 | 120 E 116TH ST | | _ | C1-1 | 9 WEST PULLMAN | Unverified | ,, |
| | 13319 S INDIANA AVE | | | | | | 4/7/2010 |
| 25-34-101-004-0000 | | Owned by City | - | RS-2 | 9 RIVERDALE | Verified | 4/7/2010 - |
| 25-22-314-043-0000 | 130 E 118TH ST | Owned by City | - | RS-3 | 9 WEST PULLMAN | Verified | 8/22/1995 - |
| 25-22-217-022-0000 | 11320 S FRONT AVE | Owned by City | - | C1-1 | 9 ROSELAND | Verified | 3/10/1997 - |
| 25-34-101-013-0000 | 13300 S PRAIRIE AVE | Owned by City | - | B3-2 | 9 RIVERDALE | Unverified | - |
| 25-22-304-028-0000 | 122 E 116TH ST | Owned by City | - | C1-1 | 9 WEST PULLMAN | Unverified | - |
| 25-27-115-014-0000 | 12042 S EDBROOKE AVE | Owned by City | - | RS-3 | 9 WEST PULLMAN | Unverified | - |
| 25-28-414-022-0000 | 12342 S EDBROOKE AVE | Owned by City | - | RS-2 | 9 WEST PULLMAN | Unverified | - |
| 25-22-303-062-0000 | 374 E KENSINGTON AVE | Owned by City | - | B3-1 | 9 WEST PULLMAN | Unverified | - |
| 25-15-118-002-0000 | 10503 S STATE ST | Owned by City | _ | RS-3 | 9 ROSELAND | Unverified | _ |
| 25-15-118-018-0000 | 10551 S STATE ST | Owned by City | _ | RS-3 | 9 ROSELAND | Unverified | |
| 25-15-119-033-0000 | 34 E 107TH ST | Owned by City | | RS-3 | 9 ROSELAND | Unverified | |
| | 234 E 134TH ST | | - | RS-2 | 9 RIVERDALE | Unverified | |
| 25-34-101-024-0000 | | | - | | | | - |
| 25-28-207-056-0000 | 11908 S STATE ST | Owned by City | - | B1-1 | 9 WEST PULLMAN | Unverified | |
| 25-22-217-023-0000 | 11326 S FRONT AVE | Owned by City | - | M1-2 | 9 ROSELAND | Verified | 3/10/1997 - |
| 25-09-427-020-0000 | 10210 S LA SALLE ST | Owned by City | - | RS-2 | 9 ROSELAND | Unverified | - |
| 25-03-404-021-0000 | 454 E 92ND ST | Owned by City | - | RS-2 | 9 CHATHAM | Unverified | - |
| 25-15-310-025-0000 | 10818 S EDBROOKE AVE | Owned by City | - | RS-3 | 9 ROSELAND | Unverified | - |
| 25-15-318-039-0000 | 10944 S EDBROOKE AVE | Owned by City | - | RT-4 | 9 ROSELAND | Unverified | |
| 25-09-416-018-0000 | 348 W 101ST PL | Owned by City | - | RS-2 | 9 ROSELAND | Unverified | - |
| 25-09-423-015-0000 | 10157 S LAFAYETTE AVE | | _ | RS-2 | 9 ROSELAND | Unverified | _ |
| 25-03-422-023-0000 | 725 E 93RD ST | | _ | RS-3 | 9 CHATHAM | Unverified | |
| 25-22-102-035-0000 | 11152 S EDBROOKE AVE | Owned by City | _ | B1-3 | 9 ROSELAND | Unverified | |
| | 11235 S MICHIGAN AVE | | | | 9 ROSELAND | | |
| 25-22-107-011-0000 | | Owned by City | - | B3-3 | | Unverified | - |
| 25-22-112-007-0000 | 11327 S MICHIGAN AVE | Owned by City | - | RS-3 | 9 ROSELAND | Unverified | - |
| 25-22-113-020-0000 | 11353 S EDBROOKE AVE | | - | RS-3 | 9 ROSELAND | Unverified | - |
| 25-22-113-062-0000 | 11321 S EDBROOKE AVE | Owned by City | - | RS-3 | 9 ROSELAND | Unverified | - |
| 25-22-307-022-0000 | 11614 S MICHIGAN AVE | Owned by City | - | C1-1 | 9 WEST PULLMAN | Unverified | - |
| 25-15-120-029-0000 | 10609 S MICHIGAN AVE | Owned by City | - | RT-4 | 9 ROSELAND | Unverified | = = |
| 25-22-313-024-0000 | 11734 S MICHIGAN AVE | Owned by City | - | B3-1 | 9 WEST PULLMAN | Unverified | - |
| 25-22-314-016-0000 | 135 E 117TH PL | Owned by City | _ | RS-3 | 9 WEST PULLMAN | Unverified | _ |
| 25-22-318-028-0000 | 11822 S MICHIGAN AVE | Owned by City | _ | B3-2 | 9 WEST PULLMAN | Unverified | |
| 25-14-101-041-0000 | 10422 S MARYLAND AVE | Owned by City | | RS-3 | 9 PULLMAN | Unverified | |
| 25-15-303-019-0000 | 10753 S EDBROOKE AVE | | | RS-3 | 9 ROSELAND | Unverified | |
| | | Owned by City | - | | | | - |
| 25-22-304-035-0000 | 140 E 116TH ST | Owned by City | - | RS-3 | 9 WEST PULLMAN | Unverified | |
| 25-09-329-025-0000 | 500 W 103RD ST | Owned by City | - | C2-1 | 9 WASHINGTON HEIGHTS | Verified | 5/5/2005 - |
| 25-22-304-032-0000 | 132 E 116TH ST | Owned by City | - | RS-3 | 9 WEST PULLMAN | Unverified | - |
| 25-22-304-033-0000 | 134 E 116TH ST | Owned by City | - | RS-3 | 9 WEST PULLMAN | Unverified | - |
| 25-22-304-031-0000 | 130 E 116TH ST | Owned by City | - | RS-3 | 9 WEST PULLMAN | Unverified | - |
| 25-27-114-021-0000 | 12040 S MICHIGAN AVE | Owned by City | - | RS-3 | 9 WEST PULLMAN | Unverified | |
| 25-27-128-005-0000 | 12201 S INDIANA AVE | Owned by City | - | RT-4 | 9 WEST PULLMAN | Unverified | - |
| 25-15-108-010-0000 | 57 E 103RD PL | Owned by City | _ | RS-3 | 9 ROSELAND | Unverified | _ |
| 25-15-118-009-0000 | 10523 S STATE ST | Owned by City | _ | RS-3 | 9 ROSELAND | Unverified | |
| 25-22-320-026-0000 | 11850 S MICHIGAN AVE | Owned by City | | B3-2 | 9 WEST PULLMAN | Unverified | |
| | | | | | | | |
| 25-03-422-001-0000 | 9301 S LYON AVE | Owned by City | - | RS-3 | 9 CHATHAM | Unverified | - |
| 25-15-310-036-0000 | 10852 S EDBROOKE AVE | ,, | - | RS-3 | 9 ROSELAND | Unverified | - |
| 25-15-317-040-0000 | 10925 S WABASH AVE | | - | RS-3 | 9 ROSELAND | Unverified | - |
| 25-09-415-004-0000 | 10010 S STATE ST | Owned by City | - | RS-3 | 9 ROSELAND | Unverified | - |
| 25-10-309-022-0000 | 53 E 100TH PL | Owned by City | - | RS-3 | 9 ROSELAND | Unverified | - |
| 25-22-106-022-0000 | 26 E 113TH ST | Owned by City | - | B3-2 | 9 ROSELAND | Unverified | - |
| 25-10-324-017-0000 | 10247 S MICHIGAN AVE | Owned by City | - | B3-1 | 9 ROSELAND | Unverified | = = |
| 25-10-324-039-0000 | 132 E 103RD ST | Owned by City | - | B3-2 | 9 ROSELAND | Unverified | |
| 25-22-306-022-0000 | 357 E KENSINGTON AVE | Owned by City | - | B3-1 | 9 WEST PULLMAN | Unverified | _ |
| 25-22-307-024-0000 | 11620 S MICHIGAN AVE | Owned by City | - | C1-1 | 9 WEST PULLMAN | Unverified | _ |
| 25-22-309-019-0000 | 11718 S MICHIGAN AVE | | - | B3-1 | 9 WEST PULLMAN | Unverified | _ |
| 25-22-318-025-0000 | 11812 S MICHIGAN AVE | Owned by City | _ | B3-2 | 9 WEST PULLMAN | Unverified | - |
| 25-22-319-009-0000 | 11825 S MICHIGAN AVE | Owned by City | _ | B3-2 | 9 WEST PULLMAN | Unverified | - |
| | 8846 S INDIANA AVE | Owned by City Owned by City | | RS-2 | 9 CHATHAM | Unverified | - |
| 25-03-108-036-0000 | | | _ | RS-2 B3-1 | | | 8/30/2005 - |
| 25-27-100-011-0000 | 25 E 119TH ST | Owned by City | | | 9 WEST PULLMAN | Verified | |
| 25-15-310-047-0000 | 10831 S MICHIGAN AVE | | - | B3-2 | 9 ROSELAND | Verified | 4/1/2002 - |
| 25-27-128-003-0000 | 12201 S INDIANA AVE | Owned by City | - | RT-4 | 9 WEST PULLMAN | Unverified | - |
| 25-27-128-008-0000 | 12215 S INDIANA AVE | | - | M3-3 | 9 WEST PULLMAN | Unverified | - |
| 25-28-414-021-0000 | 12340 S EDBROOKE AVE | Owned by City | - | RS-2 | 9 WEST PULLMAN | Unverified | - |
| 25-03-209-021-0000 | 553 E 88TH ST | Owned by City | - | RS-2 | 9 CHATHAM | Verified | 4/25/1996 - |
| 25-15-107-011-0000 | 10353 S STATE ST | Owned by City | - | RS-3 | 9 ROSELAND | Unverified | |
| 25-15-109-019-0000 | 118 E 104TH ST | Owned by City | - | RS-3 | 9 ROSELAND | Unverified | - |
| 25-15-112-018-0000 | 114 E 104TH PL | Owned by City | - | RS-3 | 9 ROSELAND | Unverified | _ |
| 25-34-106-022-0000 | 13001 S EBERHART AVE | | _ | C2-1 | 9 RIVERDALE | Unverified | |
| 25-28-207-024-0000 | 11902 S STATE ST | | _ | B1-1 | 9 WEST PULLMAN | Unverified | _ |
| | | Owned by City | - | | | | |
| 25-22-320-017-0000 | 22 E 119TH ST | Owned by City | - | RS-3 | 9 WEST PULLMAN | Unverified | - |
| 25-22-320-023-0000 | 11834 S MICHIGAN AVE | ,, | - | B3-2 | 9 WEST PULLMAN | Unverified | - |
| 25-03-415-010-0000 | 625 E 92ND PL | | - | RS-3 | 9 CHATHAM | Unverified | - |
| 25-10-308-012-0000 | 17 E 100TH ST | Owned by City | - | RS-3 | 9 ROSELAND | Unverified | - |
| 25-15-322-016-0000 | 127 E 110TH ST | Owned by City | - | RT-4 | 9 ROSELAND | Unverified | - |
| 25-15-322-026-0000 | 11036 S EDBROOKE AVE | Owned by City | - | RT-4 | 9 ROSELAND | Unverified | - |
| 25-15-404-052-0000 | 10760 S CHAMPLAIN AVE | Owned by City | - | RS-3 | 9 PULLMAN | Unverified | - |
| 25-22-101-010-0000 | 27 E 111TH PL | Owned by City | - | B3-2 | 9 ROSELAND | Unverified | |
| 25-22-101-025-0000 | 30 E 112TH ST | Owned by City | - | B1-2 | 9 ROSELAND | Unverified | _ |
| 25-22-101-026-0000 | 32 E 112TH ST | Owned by City | - | B1-2 | 9 ROSELAND | Unverified | _ |
| 25-22-112-025-0000 | 11417 S MICHIGAN AVE | | - | C1-3 | 9 ROSELAND | Unverified | _ |
| 25-22-112-025-0000 | 383 E KENSINGTON AVE | Owned by City | _ | B3-1 | 9 WEST PULLMAN | Unverified | _ |
| | | | _ | | | | - |
| 25-22-310-005-0000 | 11717 S MICHIGAN AVE | Owned by City | - | B3-1 | 9 WEST PULLMAN | Unverified | - |
| 25-22-312-021-0000 | 345 E 116TH ST | Owned by City | - | RS-3 | 9 WEST PULLMAN | Unverified | - |
| | | Owned by City | - | B3-2 | 9 WEST PULLMAN | Unverified | - |
| 25-22-318-027-0000 | 11820 S MICHIGAN AVE | | | | | | |
| 25-22-318-029-0000 | 11824 S MICHIGAN AVE | Owned by City | - | B3-2 | 9 WEST PULLMAN | Unverified | - |
| | | | - | | | | - - |

| 25-15-121-026-0000 | 10605 S EDBROOKE AVE | Owned by City | - | RS-3 | 9 ROSELAND | Unverified | - | - |
|--------------------|---------------------------|---------------|---|---------|----------------------|--------------------|-------|---------|
| 25-15-212-054-0000 | 10400 S CORLISS AVE | Owned by City | - | RS-3 | 9 PULLMAN | Unverified | - | - |
| 25-15-228-001-0000 | 10601 S CHAMPLAIN AVE | Owned by City | - | RS-3 | 9 PULLMAN | Unverified | - | - |
| 25-15-301-029-0000 | 10744 S MICHIGAN AVE | Owned by City | - | B3-2 | 9 ROSELAND | Unverified | - | - |
| 25-22-306-026-0000 | 371 E KENSINGTON AVE | Owned by City | - | B3-1 | 9 WEST PULLMAN | Partially Verified | 9/7, | /2005 - |
| 25-22-311-013-0000 | 11631 S INDIANA AVE | Owned by City | Υ | RS-3 | 9 WEST PULLMAN | Partially Verified | - | - |
| 25-22-304-034-0000 | 136 E 116TH ST | Owned by City | - | RS-3 | 9 WEST PULLMAN | Unverified | - | - |
| 25-03-426-002-0000 | 9405 S BURNSIDE AVE | Owned by City | - | RS-3 | 9 CHATHAM | Verified | 7/25, | /2002 - |
| 25-27-104-040-0000 | 11956 S PRAIRIE AVE | Owned by City | - | RS-3 | 9 WEST PULLMAN | Unverified | - | - |
| 25-28-414-018-0000 | 12330 S EDBROOKE AVE | Owned by City | - | RS-2 | 9 WEST PULLMAN | Unverified | - | - |
| 25-28-414-019-0000 | 12334 S EDBROOKE AVE | Owned by City | - | RS-2 | 9 WEST PULLMAN | Unverified | - | - |
| 25-28-415-007-0000 | 12323 S EDBROOKE AVE | Owned by City | - | RS-2 | 9 WEST PULLMAN | Unverified | - | - |
| 25-28-415-008-0000 | 12327 S EDBROOKE AVE | Owned by City | - | RS-2 | 9 WEST PULLMAN | Unverified | - | - |
| 25-28-415-011-0000 | 12337 S EDBROOKE AVE | Owned by City | - | RS-2 | 9 WEST PULLMAN | Unverified | - | - |
| 25-15-107-012-0000 | 10355 S STATE ST | Owned by City | - | RS-3 | 9 ROSELAND | Unverified | - | - |
| 25-15-111-045-0000 | 61 E 104TH ST | Owned by City | - | PD 1120 | 9 ROSELAND | Unverified | - | - |
| 25-34-404-006-0000 | 13421 S EVANS AVE | Owned by City | - | RS-2 | 9 RIVERDALE | Unverified | = | - |
| 25-28-207-023-0000 | 11900 S STATE ST | Owned by City | - | B1-1 | 9 WEST PULLMAN | Unverified | = | - |
| 25-28-207-025-0000 | 11904 S STATE ST | Owned by City | - | B1-1 | 9 WEST PULLMAN | Unverified | = | - |
| 25-09-323-015-0000 | 442 W 102ND ST | Owned by City | - | RS-2 | 9 WASHINGTON HEIGHTS | Unverified | = | - |
| 25-09-427-033-0000 | 158 W 103RD ST | Owned by City | - | B3-1 | 9 ROSELAND | Unverified | = | - |
| 25-10-324-002-0000 | 10207 S MICHIGAN AVE | Owned by City | - | C1-1 | 9 ROSELAND | Unverified | = | - |
| 25-15-322-015-0000 | 123 E 110TH ST | Owned by City | - | RT-4 | 9 ROSELAND | Unverified | - | - |
| 25-15-323-030-0000 | 156 E 111TH ST | Owned by City | - | RT-4 | 9 ROSELAND | Unverified | - | - |
| 25-15-404-056-0000 | 10770 S CHAMPLAIN AVE | Owned by City | - | RS-3 | 9 PULLMAN | Unverified | - | - |
| 25-22-101-024-0000 | 26 E 112TH ST | Owned by City | - | B1-2 | 9 ROSELAND | Unverified | - | - |
| 25-22-101-027-0000 | 34 E 112TH ST | Owned by City | - | B1-2 | 9 ROSELAND | Unverified | - | - |
| 25-22-112-009-0000 | 11339 S MICHIGAN AVE | Owned by City | - | RS-3 | 9 ROSELAND | Unverified | - | - |
| 25-22-113-006-0000 | 11315 S EDBROOKE AVE | Owned by City | - | RS-3 | 9 ROSELAND | Unverified | - | - |
| 25-22-310-006-0000 | 11723 S MICHIGAN AVE | Owned by City | - | B3-1 | 9 WEST PULLMAN | Unverified | = | - |
| 25-15-120-070-0000 | 10622 S EDBROOKE AVE | Owned by City | - | RS-3 | 9 ROSELAND | Unverified | - | - |
| 25-22-319-002-0000 | 11805 S MICHIGAN AVE | Owned by City | - | B3-2 | 9 WEST PULLMAN | Unverified | - | - |
| 25-14-101-032-0000 | 10404 S MARYLAND AVE | Owned by City | - | RS-3 | 9 PULLMAN | Unverified | - | - |
| 25-14-101-042-0000 | 10426 S MARYLAND AVE | Owned by City | - | RS-3 | 9 PULLMAN | Unverified | - | - |
| 25-15-121-076-0000 | 142 E 107TH ST | Owned by City | - | RS-3 | 9 ROSELAND | Unverified | = | - |
| 25-15-300-006-0000 | 10717 S STATE ST | Owned by City | - | RS-3 | 9 ROSELAND | Unverified | - | - |
| 25-15-300-008-0000 | 10721 S STATE ST | Owned by City | - | RS-3 | 9 ROSELAND | Unverified | = | - |
| 25-22-311-012-0000 | 11633 S INDIANA AVE | Owned by City | Υ | RS-3 | 9 WEST PULLMAN | Partially Verified | - | - |
| 25-15-406-049-0000 | 10801 S COTTAGE GROVE AVE | Owned by City | Υ | M1-1 | 9 PULLMAN | Unverified | - | - |
| 25-22-316-001-0000 | 319 E 117TH ST | Owned by City | - | M1-1 | 9 WEST PULLMAN | Unverified | - | - |
| 25-27-129-033-0000 | 12254 S MICHIGAN AVE | Owned by City | - | B3-1 | 9 WEST PULLMAN | Unverified | - | - |
| 25-28-415-010-0000 | 12333 S EDBROOKE AVE | Owned by City | - | RS-2 | 9 WEST PULLMAN | Unverified | - | - |
| 25-22-303-065-0000 | 382 E KENSINGTON AVE | Owned by City | - | B3-1 | 9 WEST PULLMAN | Unverified | - | - |
| 25-15-112-017-0000 | 10421 S MICHIGAN AVE | Owned by City | - | C1-1 | 9 ROSELAND | Unverified | - | - |
| 25-15-119-014-0000 | 10549 S WABASH AVE | Owned by City | - | RS-3 | 9 ROSELAND | Unverified | - | - |
| 25-15-119-038-0000 | 46 E 107TH ST | Owned by City | - | B1-1 | 9 ROSELAND | Unverified | - | - |
| 25-15-119-057-0000 | 10564 S MICHIGAN AVE | Owned by City | - | RS-3 | 9 ROSELAND | Unverified | - | - |
| 25-28-205-047-0000 | 109 W 119TH ST | Owned by City | - | B1-1 | 9 WEST PULLMAN | Unverified | - | - |
| 25-34-314-020-0000 | 541 E 134TH ST | Owned by City | - | M1-1 | 9 RIVERDALE | Unverified | - | - |
| 25-27-102-028-0000 | 11938 S MICHIGAN AVE | Owned by City | - | B3-1 | 9 WEST PULLMAN | Unverified | - | - |
| 25-22-321-003-0000 | 11839 S MICHIGAN AVE | Owned by City | - | B3-2 | 9 WEST PULLMAN | Unverified | - | - |
| 25-22-324-002-0000 | 332 E 119TH ST | Owned by City | - | RS-3 | 9 WEST PULLMAN | Unverified | - | - |
| 25-03-404-020-0000 | 452 E 92ND ST | Owned by City | - | RS-2 | 9 CHATHAM | Unverified | - | - |
| 25-15-318-011-0000 | 10925 S MICHIGAN AVE | Owned by City | - | B3-2 | 9 ROSELAND | Unverified | - | - |
| 25-15-318-017-0000 | 10941 S MICHIGAN AVE | Owned by City | - | B3-2 | 9 ROSELAND | Unverified | - | - |
| 25-15-318-018-0000 | 10945 S MICHIGAN AVE | Owned by City | - | B3-2 | 9 ROSELAND | Unverified | - | - |
| 25-22-101-011-0000 | 29 E 111TH PL | Owned by City | - | B3-2 | 9 ROSELAND | Unverified | - | - |
| 25-10-324-004-0000 | 10209 S MICHIGAN AVE | Owned by City | - | C1-1 | 9 ROSELAND | Unverified | - | - |
| 25-22-112-004-0000 | 11315 S MICHIGAN AVE | Owned by City | - | B3-2 | 9 ROSELAND | Unverified | - | - |
| 25-22-116-055-0000 | 11418 S CALUMET AVE | Owned by City | - | RS-3 | 9 ROSELAND | Unverified | - | - |
| 25-22-306-021-0000 | 355 E KENSINGTON AVE | Owned by City | - | B3-1 | 9 WEST PULLMAN | Unverified | - | - |
| 25-22-310-002-0000 | 11707 S MICHIGAN AVE | Owned by City | - | B3-1 | 9 WEST PULLMAN | Unverified | - | - |
| 25-15-120-002-0000 | 10503 S MICHIGAN AVE | Owned by City | - | C1-1 | 9 ROSELAND | Unverified | - | - |
| 25-15-100-012-0000 | 8 E 103RD PL | Owned by City | - | RS-3 | 9 ROSELAND | Unverified | - | - |
| 25-15-107-009-0000 | 10347 S STATE ST | Owned by City | - | RS-3 | 9 ROSELAND | Unverified | - | - |
| 25-15-218-074-0000 | 658 E 105TH PL | Owned by City | - | RS-3 | 9 PULLMAN | Unverified | = | - |
| 25-15-303-034-0000 | 10754 S INDIANA AVE | Owned by City | - | RS-3 | 9 ROSELAND | Unverified | = | - |
| 25-15-310-039-0000 | 10831 S MICHIGAN AVE | Owned by City | - | B3-2 | 9 ROSELAND | Verified | 4/1, | /2002 - |
| 25-28-206-020-0000 | 11941 S PERRY AVE | Owned by City | - | RS-3 | 9 WEST PULLMAN | Verified | 8/18, | /2010 - |
| 25-27-114-017-0000 | 35 E 120TH ST | Owned by City | - | RS-3 | 9 WEST PULLMAN | Verified | | /2005 - |
| 25-10-317-035-0000 | 10122 S INDIANA AVE | Owned by City | - | RS-3 | 9 ROSELAND | Unverified | = | - |
| 25-22-304-008-0000 | 11579 S MICHIGAN AVE | Owned by City | - | C1-1 | 9 WEST PULLMAN | Unverified | - | - |
| 25-15-118-032-0000 | 10631 S STATE ST | Owned by City | - | RS-3 | 9 ROSELAND | Verified | 8/30, | /2005 - |
| 25-28-415-005-0000 | 12315 S EDBROOKE AVE | Owned by City | - | RS-2 | 9 WEST PULLMAN | Unverified | - | - |
| 25-28-415-009-0000 | 12329 S EDBROOKE AVE | Owned by City | - | RS-2 | 9 WEST PULLMAN | Unverified | - | - |
| 25-22-301-005-0000 | 11517 S MICHIGAN AVE | Owned by City | - | C1-1 | 9 WEST PULLMAN | Unverified | - | - |
| 25-22-303-061-0000 | 372 E KENSINGTON AVE | Owned by City | - | B3-1 | 9 WEST PULLMAN | Unverified | - | - |
| 25-22-304-025-0000 | 165 E KENSINGTON AVE | Owned by City | - | RS-3 | 9 WEST PULLMAN | Unverified | - | - |
| 25-15-119-056-0000 | 10562 S MICHIGAN AVE | Owned by City | - | RS-3 | 9 ROSELAND | Unverified | - | - |
| 25-34-106-021-0000 | 13007 S EBERHART AVE | Owned by City | - | C2-1 | 9 RIVERDALE | Unverified | - | - |
| 25-22-321-002-0000 | 11837 S MICHIGAN AVE | Owned by City | - | B3-2 | 9 WEST PULLMAN | Unverified | - | - |
| 25-15-311-038-0000 | 10853 S EDBROOKE AVE | Owned by City | - | RS-3 | 9 ROSELAND | Unverified | - | - |
| 25-15-321-012-0000 | 11026 S MICHIGAN AVE | Owned by City | - | B1-3 | 9 ROSELAND | Unverified | - | - |
| 25-09-422-013-0000 | 10139 S PERRY AVE | Owned by City | - | RS-2 | 9 ROSELAND | Unverified | - | - |
| 25-10-308-011-0000 | 15 E 100TH ST | Owned by City | - | RS-3 | 9 ROSELAND | Unverified | - | - |
| 25-10-323-048-0000 | 28 E 103RD ST | Owned by City | - | B3-1 | 9 ROSELAND | Unverified | - | - |
| 25-10-324-001-0000 | 10205 S MICHIGAN AVE | Owned by City | - | C1-1 | 9 ROSELAND | Unverified | - | - |
| 25-15-323-010-0000 | 11029 S EDBROOKE AVE | Owned by City | - | RT-4 | 9 ROSELAND | Unverified | - | - |
| 25-22-101-023-0000 | 24 E 112TH ST | Owned by City | - | B1-2 | 9 ROSELAND | Unverified | - | - |
| 25-22-112-010-0000 | 11341 S MICHIGAN AVE | Owned by City | - | RS-3 | 9 ROSELAND | Unverified | - | - |
| 25-22-112-011-0000 | 11343 S MICHIGAN AVE | Owned by City | - | RS-3 | 9 ROSELAND | Unverified | - | - |
| 25-22-112-026-0000 | 11421 S MICHIGAN AVE | Owned by City | - | B3-2 | 9 ROSELAND | Unverified | - | - |
| 25-22-113-015-0000 | 11341 S EDBROOKE AVE | Owned by City | - | RS-3 | 9 ROSELAND | Unverified | - | - |
| 25-22-307-023-0000 | 11616 S MICHIGAN AVE | Owned by City | - | C1-1 | 9 WEST PULLMAN | Unverified | - | - |
| 25-22-313-027-0000 | 11742 S MICHIGAN AVE | Owned by City | - | B3-1 | 9 WEST PULLMAN | Unverified | - | - |
| 25-14-101-031-0000 | 10400 S MARYLAND AVE | Owned by City | - | RS-3 | 9 PULLMAN | Unverified | - | - |
| 25-09-311-013-0000 | 10047 S LOWE AVE | Owned by City | - | RS-2 | 9 WASHINGTON HEIGHTS | Unverified | - | - |
| 25-15-310-043-0000 | 10813 S MICHIGAN AVE | Owned by City | - | B3-2 | 9 ROSELAND | Unverified | - | - |
| 25-28-414-020-0000 | 12336 S EDBROOKE AVE | Owned by City | - | RS-2 | 9 WEST PULLMAN | Unverified | = | - |
| 25-34-312-016-0000 | 13633 S INDIANA AVE | Owned by City | - | B3-1 | 9 RIVERDALE | Unverified | - | - |
| 25-34-115-032-0000 | 13340 S RIVERDALE AVE | Owned by City | - | RS-3 | 9 RIVERDALE | Unverified | - | - |
| | | | | | | | | |

| 25-34-404-014-0000 | 13416 S CORLISS AVE | Owned by City | - | RS-2 | 9 RIVERDALE | Unverified | - | - |
|------------------------------------------|---------------------------------------------|--------------------------------|---|--------------|-------------------------------|--------------------------|-------------|---|
| 25-34-103-030-0000 | 13300 S DR MARTIN LUTHER KING JR DR | Owned by City | - | RS-2 | 9 RIVERDALE | Partially Verified | - | - |
| 25-34-312-073-0000 | 213 E 136TH PL | Owned by City | - | RS-2 | 9 RIVERDALE | Partially Verified | - | - |
| 25-10-309-057-0000 | 10048 S MICHIGAN AVE | Owned by City | - | C1-1 | 9 ROSELAND | Partially Verified | - | - |
| 25-34-407-007-0000 | 13425 S MARYLAND AVE | Owned by City | - | RS-2 | 9 RIVERDALE | Unverified | - | - |
| 25-15-310-011-0000 | 10833 S MICHIGAN AVE | Owned by City | _ | B3-2 | 9 ROSELAND | Unverified | _ | _ |
| 25-34-408-005-0000 | 919 E 134TH ST | Owned by City | | RS-2 | 9 RIVERDALE | Unverified | | |
| | | | | | | | | |
| 25-34-309-025-0000 | 356 E 136TH ST | Owned by City | - | RS-2 | 9 RIVERDALE | Partially Verified | - | - |
| 25-22-306-012-0000 | 333 E KENSINGTON AVE | Owned by City | - | B3-1 | 9 WEST PULLMAN | Unverified | - | - |
| 25-34-408-015-0000 | 957 E 134TH ST | Owned by City | - | RS-2 | 9 RIVERDALE | Unverified | = | - |
| 25-28-204-024-0000 | 11918 S LA SALLE ST | Owned by City | - | RS-3 | 9 WEST PULLMAN | Unverified | - | - |
| 25-34-404-003-0000 | 13409 S EVANS AVE | Owned by City | - | RS-2 | 9 RIVERDALE | Unverified | - | - |
| 25-34-304-002-0000 | 13400 S ST LAWRENCE AVE | Owned by City | - | M1-1 | 9 RIVERDALE | Unverified | = | - |
| 25-34-403-035-0000 | 636 E 134TH PL | Owned by City | - | RS-2 | 9 RIVERDALE | Unverified | - | - |
| 25-34-403-005-0000 | 621 E 134TH ST | Owned by City | _ | RS-2 | 9 RIVERDALE | Unverified | - | _ |
| 25-15-203-031-0000 | 625 E 103RD ST | Owned by City | _ | B3-1 | 9 ROSELAND | Unverified | _ | _ |
| | | Owned by City | | B3-2 | 9 ROSELAND | Unverified | | |
| 25-22-106-013-0000 | 31 E 112TH PL | | - | | | | - | - |
| 25-27-114-018-0000 | 39 E 120TH PL | Owned by City | - | RS-3 | 9 WEST PULLMAN | Unverified | - | - |
| 25-22-310-021-0000 | 147 E 117TH ST | Owned by City | - | RS-3 | 9 WEST PULLMAN | Partially Verified | - | - |
| 25-15-318-005-0000 | 10911 S MICHIGAN AVE | Owned by City | - | B3-2 | 9 ROSELAND | Unverified | - | - |
| 25-03-422-002-0000 | 9311 S LYON AVE | Owned by City | - | RS-3 | 9 CHATHAM | Partially Verified | = | - |
| 25-34-406-026-0000 | 13430 S MARYLAND AVE | Owned by City | - | RS-2 | 9 RIVERDALE | Unverified | - | - |
| 25-34-301-011-0000 | 349 E 134TH ST | Owned by City | - | RS-2 | 9 RIVERDALE | Unverified | - | - |
| 25-34-308-007-0000 | 13569 S INDIANA AVE | Owned by City | - | B3-1 | 9 RIVERDALE | Unverified | - | - |
| 25-27-115-018-0000 | 12048 S EDBROOKE AVE | Owned by City | - | RS-3 | 9 WEST PULLMAN | Unverified | - | - |
| 25-15-302-037-0000 | 10709 S MICHIGAN AVE | Owned by City | - | B3-2 | 9 ROSELAND | Unverified | - | - |
| 25-15-218-056-0000 | 10500 S CORLISS AVE | Owned by City | _ | RS-3 | 9 PULLMAN | Partially Verified | _ | _ |
| 25-15-321-017-0000 | 11034 S WABASH AVE | Owned by City | _ | B3-2 | 9 ROSELAND | Unverified | _ | _ |
| | | | | | | | | |
| 25-15-322-004-0000 | 11017 S MICHIGAN AVE | Owned by City | - | B1-3 | 9 ROSELAND | Unverified | = | - |
| 25-34-301-014-0000 | 13423 S FOREST AVE | Owned by City | - | RS-2 | 9 RIVERDALE | Unverified | - | - |
| 25-34-406-018-0000 | 13420 S MARYLAND AVE | Owned by City | - | RS-2 | 9 RIVERDALE | Unverified | = | - |
| 25-34-403-006-0000 | 625 E 134TH ST | Owned by City | - | RS-2 | 9 RIVERDALE | Unverified | - | - |
| 25-22-106-017-0000 | 10 E 113TH ST | Owned by City | - | B3-2 | 9 ROSELAND | Unverified | = | - |
| 25-34-300-012-0000 | 251 E 134TH ST | Owned by City | - | RS-2 | 9 RIVERDALE | Unverified | - | - |
| 25-34-408-003-0000 | 911 E 134TH ST | Owned by City | - | RS-2 | 9 RIVERDALE | Unverified | - | - |
| 25-15-302-013-0000 | 10749 S MICHIGAN AVE | Owned by City | _ | B3-2 | 9 ROSELAND | Partially Verified | _ | _ |
| 25-34-300-013-0000 | 257 E 134TH ST | Owned by City | | RS-2 | 9 RIVERDALE | Unverified | | |
| | 13431 S MARYLAND AVE | | | RS-2 | | Unverified | | |
| 25-34-407-015-0000 | | Owned by City | - | | 9 RIVERDALE | | - | - |
| 25-34-403-040-0000 | 656 E 134TH PL | Owned by City | - | RS-2 | 9 RIVERDALE | Unverified | - | - |
| 25-22-314-006-0000 | 11757 S MICHIGAN AVE | Owned by City | - | B3-1 | 9 WEST PULLMAN | Unverified | - | - |
| 25-22-321-046-0000 | 126 E 119TH ST | Owned by City | - | RS-3 | 9 WEST PULLMAN | Unverified | = | - |
| 25-34-103-029-0000 | 13312 S DR MARTIN LUTHER KING JR DR | Owned by City | - | RS-2 | 9 RIVERDALE | Partially Verified | - | - |
| 25-34-403-023-0000 | 729 E 134TH ST | Owned by City | - | RS-2 | 9 RIVERDALE | Unverified | = | - |
| 25-34-101-022-0000 | 226 E 134TH ST | Owned by City | - | RS-2 | 9 RIVERDALE | Unverified | - | - |
| 25-22-318-022-0000 | 34 E 118TH PL | Owned by City | _ | RS-3 | 9 WEST PULLMAN | Unverified | - | _ |
| 25-34-407-003-0000 | 13409 S MARYLAND AVE | Owned by City | _ | RS-2 | 9 RIVERDALE | Partially Verified | _ | _ |
| 25-34-403-034-0000 | 632 E 134TH PL | | _ | RS-2 | 9 RIVERDALE | Unverified | | |
| | | Owned by City | - | | | | - | - |
| 25-34-404-018-0000 | 13432 S CORLISS AVE | Owned by City | - | RS-2 | 9 RIVERDALE | Unverified | = | - |
| 25-34-302-016-0000 | 426 E 134TH PL | Owned by City | - | M1-1 | 9 RIVERDALE | Unverified | = | - |
| 25-34-312-050-0000 | 305 E 137TH ST | Owned by City | - | RS-2 | 9 RIVERDALE | Unverified | - | - |
| 25-34-310-002-0000 | 13615 S INDIANA AVE | Owned by City | - | B3-1 | 9 RIVERDALE | Unverified | - | - |
| 25-34-407-011-0000 | 13431 S MARYLAND AVE | Owned by City | - | RS-2 | 9 RIVERDALE | Unverified | - | - |
| 25-34-406-008-0000 | 13429 S CORLISS AVE | Owned by City | - | RS-2 | 9 RIVERDALE | Unverified | - | - |
| 25-34-403-014-0000 | 657 E 134TH ST | Owned by City | - | RS-2 | 9 RIVERDALE | Unverified | - | - |
| 25-27-126-030-0000 | 12204 S MICHIGAN AVE | Owned by City | - | RS-3 | 9 WEST PULLMAN | Unverified | - | - |
| 25-34-308-011-0000 | 231 E 135TH PL | Owned by City | - | RS-2 | 9 RIVERDALE | Unverified | - | - |
| 25-27-126-041-0000 | 12208 S MICHIGAN AVE | Owned by City | _ | RS-3 | 9 WEST PULLMAN | Unverified | = | _ |
| 25-34-403-002-0000 | 609 E 134TH ST | Owned by City | _ | RS-2 | 9 RIVERDALE | Unverified | _ | _ |
| 25-03-404-026-0000 | 411 E 91ST PL | Owned by City | | RS-2 | 9 CHATHAM | Unverified | | |
| | | | _ | RS-2 | | Unverified | | |
| 25-34-301-015-0000 | 13427 S FOREST AVE 10018 S PARNELL AVE | Owned by City | - | | 9 RIVERDALE | | - | - |
| 25-09-312-020-0000 | | Owned by City | - | RS-2 | 9 WASHINGTON HEIGHTS | Partially Verified | = | - |
| 25-09-328-010-0000 | 10200 S PARNELL AVE | Owned by City | - | RS-2 | 9 WASHINGTON HEIGHTS | Unverified | - | - |
| 25-03-404-018-0000 | 448 E 92ND ST | Owned by City | - | RS-2 | 9 CHATHAM | Unverified | - | - |
| 25-22-110-012-0000 | 31 E 113TH PL | Owned by City | - | B3-2 | 9 ROSELAND | Unverified | = | - |
| 25-22-306-002-0000 | 305 E KENSINGTON AVE | Owned by City | - | B3-1 | 9 WEST PULLMAN | Partially Verified | - | - |
| 25-22-103-041-0000 | 11117 S EDBROOKE AVE | Owned by City | - | RT-4 | 9 ROSELAND | Partially Verified | = | - |
| 25-27-111-007-0000 | 12021 S INDIANA AVE | Owned by City | - | RS-3 | 9 WEST PULLMAN | Unverified | - | - |
| 25-34-403-004-0000 | 617 E 134TH ST | Owned by City | _ | RS-2 | 9 RIVERDALE | Unverified | = | _ |
| 25-15-109-007-0000 | 10353 S MICHIGAN AVE | Owned by City | _ | C1-1 | 9 ROSELAND | Unverified | _ | _ |
| 25-15-317-024-0000 | 10912 S MICHIGAN AVE | Owned by City | | B3-2 | 9 ROSELAND | Unverified | | |
| | 126 W 103RD ST | Owned by City | | | | | | |
| 25-09-427-041-0000 | | | - | B3-1 | 9 ROSELAND | Unverified | - | - |
| 25-34-310-007-0000 | 227 E 136TH ST | Owned by City | - | RS-2 | 9 RIVERDALE | Unverified | - | - |
| 25-34-406-012-0000 | 13449 S CORLISS AVE | Owned by City | - | RS-2 | 9 RIVERDALE | Unverified | - | - |
| 25-28-203-004-0000 | 217 W 119TH ST | Owned by City | - | B1-1 | 9 WEST PULLMAN | Unverified | - | - |
| 25-34-403-041-0000 | 658 E 134TH PL | Owned by City | - | RS-2 | 9 RIVERDALE | Unverified | - | - |
| 25-34-310-054-0000 | 328 E 136TH PL | Owned by City | - | RS-2 | 9 RIVERDALE | Unverified | - | - |
| 25-34-310-053-0000 | 324 E 136TH PL | Owned by City | - | RS-2 | 9 RIVERDALE | Unverified | - | - |
| 25-09-328-011-0000 | 10202 S PARNELL AVE | Owned by City | - | RS-2 | 9 WASHINGTON HEIGHTS | Unverified | - | - |
| 25-34-406-013-0000 | 13400 S MARYLAND AVE | Owned by City | - | RS-2 | 9 RIVERDALE | Unverified | - | - |
| 25-34-408-013-0000 | 951 E 134TH ST | Owned by City | - | RS-2 | 9 RIVERDALE | Unverified | _ | _ |
| 25-34-404-002-0000 | 13405 S EVANS AVE | Owned by City | _ | RS-2 | 9 RIVERDALE | Unverified | _ | _ |
| 25-34-404-002-0000 | 11323 S MICHIGAN AVE | Owned by City Owned by City | - | RS-2 B3-2 | 9 ROSELAND | Unverified | | - |
| | | | - | | | | - | - |
| 25-22-314-004-0000 | 11747 S MICHIGAN AVE | Owned by City | - | B3-1 | 9 WEST PULLMAN | Unverified | - | - |
| 25-15-310-042-0000 | 10811 S MICHIGAN AVE | Owned by City | - | B3-2 | 9 ROSELAND | Unverified | - | - |
| 25-34-101-020-0000 | 13336 S PRAIRIE AVE | Owned by City | - | RM-5 | 9 RIVERDALE | Partially Verified | - | - |
| 25-34-404-016-0000 | 13424 S CORLISS AVE | Owned by City | - | RS-2 | 9 RIVERDALE | Unverified | - | - |
| 25-34-310-022-0000 | 313 E 136TH ST | Owned by City | - | RS-2 | 9 RIVERDALE | Unverified | - | - |
| 25-28-205-022-0000 | 11949 S LA SALLE ST | Owned by City | - | RS-3 | 9 WEST PULLMAN | Unverified | - | - |
| 25-15-119-039-0000 | 46 E 107TH ST | Owned by City | - | B1-1 | 9 ROSELAND | Unverified | = | - |
| 25-27-116-017-0000 | 12052 S INDIANA AVE | Owned by City | - | RS-3 | 9 WEST PULLMAN | Unverified | - | - |
| 25-34-407-005-0000 | 13417 S MARYLAND AVE | Owned by City | - | RS-2 | 9 RIVERDALE | Unverified | - | - |
| 25-34-406-004-0000 | 13413 S CORLISS AVE | Owned by City | _ | RS-2 | 9 RIVERDALE | Unverified | _ | _ |
| 25-33-202-002-0000 | 13340 S INDIANA AVE | Owned by City | - | M1-1 | 9 RIVERDALE | Unverified | _ | |
| | | | - | | | | | - |
| 25-34-102-010-0000 | 13304 S CALUMET AVE | Owned by City | - | RS-2 | 9 RIVERDALE | Unverified | - | - |
| 25-27-126-029-0000 | 12200 S MICHIGAN AVE | Owned by City | - | RS-3 | 9 WEST PULLMAN | Unverified | - | - |
| 25-34-408-004-0000 | 915 E 134TH ST | Owned by City | - | RS-2 | 9 RIVERDALE | Unverified | - | - |
| | | | _ | RS-2 | 9 RIVERDALE | Unverified | - | - |
| 25-34-102-011-0000 | 13310 S CALUMET AVE | Owned by City | - | | | | | |
| 25-34-102-011-0000 25-34-404-019-0000 | 13310 S CALUMET AVE 13436 S CORLISS AVE | Owned by City Owned by City | - | RS-2 | 9 RIVERDALE | Unverified | - | - |
| | | | - | | | | - | - |
| 25-34-404-019-0000 | 13436 S CORLISS AVE | Owned by City | - | RS-2 | 9 RIVERDALE | Unverified | - - | - |
| 25-34-404-019-0000 25-22-306-016-0000 | 13436 S CORLISS AVE 343 E KENSINGTON AVE | Owned by City Owned by City | - | RS-2 B3-1 | 9 RIVERDALE 9 WEST PULLMAN | Unverified Unverified | - - - | - |

| 25-22-106-034-0000 | 11254 S MICHIGAN AVE | Owned by City | - | B1-3 | 9 ROSELAND | Unverified | - | - |
|---------------------------------------------------------------------------------------------------------------------------------------------------------------------------------------------------------------------------------------------------------------------------------------------------------------------------------------------------------------------------------------------------------------------------------------------------------------------------------------------------------------------------------------------------------------------------------------------------------------------------------------------------------------------------------------------------------------------------------------------------------------------------------------------------------------------------------------------------------------------------------------|--------------------------------------------------------------------------------------------------------------------------------------------------------------------------------------------------------------------------------------------------------------------------------------------------------------------------------------------------------------------------------------------------------------------------------------------------------------------------------------------------------------------------------------------------------------------------------------------------------------------------------------------------------------------------------------------------------------------------------------------------------------------------------------------------------------------------------------------------------------------------------------------------------------------------------------------------------------------------------------------------------------------------------------------------------------------------------------------------------------------------------------------------------------------------------------------------------------------------------------------------------------------------------------------------------------------------------------------------------------------------------------------------------------------------------------------------------------------------------------------------------------------------------------------------------------------------------------------------------------------------------------------------------------------------------------------------------------------------------------------------------------------------------------------------------------------------------------------------------------------------------------------------------------------------------------------------------------------------------------------------------------------------------------------------------------------------------------------------------------------------------|-------------------------------------------------------------------------------------------------------------------------------------------------------------------------------------------------------------------------------------------------------------------------------------------------------------------------------------------------------------------------------------------------------------------------------------------------------------------------------------------------------------------------------------------------------------------------------------------------------------------------------------------------------------------------------------------------------------------------------------------------------------------------------------------------------------------------------------------------------------------------------------------------------------------------------------------------------------------------------------------------------------------------------------------------------------------------------------------------------------------------------------------------------------------------------------------------------------------------------------------------------------------|----------------------------|------------------------------------------------------------------------------------------------------------------------------------------------------------------------------------------------------------------------------------------------------------------------------|----------------------------------------------------------------------------------------------------------------------------------------------------------------------------------------------------------------------------------------------------------------------------------------------------------------------------------------------------------------------------------------------------------------------------------------------------------------------------------------------------------------------------------------------------------------------------------------------------------------------------------------------------------------------------------------------------------------------------------------------------------------------------------------------------------------------|---------------------------------------------------------------------------------------------------------------------------------------------------------------------------------------------------------------------------------------------------------------------------------------------------------------------------------------------------------------------------------------------------------------------------------------------------------------------------------------------------------------------------------------------------------------------------------------------------------------------------------------------------------------------------------------------------------------------------------|-----------------------|-----------------------|
| 25-22-110-024-0000 | 11340 S MICHIGAN AVE | Owned by City | - | B3-2 | 9 ROSELAND | Unverified | - | - |
| 25-34-312-075-0000 | 13701 S LEYDEN AVE | Owned by City | - | B3-1 | 9 RIVERDALE | Partially Verified | - | - |
| 25-34-406-017-0000 | 13416 S MARYLAND AVE | Owned by City | _ | RS-2 | 9 RIVERDALE | Unverified | - | - |
| 25-27-129-037-0000 | 41 E 122ND PL | Owned by City | _ | RS-3 | 9 WEST PULLMAN | Unverified | = | _ |
| 25-34-404-005-0000 | 13417 S EVANS AVE | | _ | RS-2 | 9 RIVERDALE | Unverified | | |
| | | Owned by City | - | | | | - | - |
| 25-34-116-013-0000 | 13276 S VERNON AVE | Owned by City | - | RS-3 | 9 RIVERDALE | Unverified | - | - |
| 25-34-314-023-0000 | 549 E 134TH ST | Owned by City | - | M1-1 | 9 RIVERDALE | Unverified | - | - |
| 25-34-403-010-0000 | 641 E 134TH ST | Owned by City | - | RS-2 | 9 RIVERDALE | Unverified | = | - |
| 25-22-310-019-0000 | 143 E 117TH ST | Owned by City | - | RS-3 | 9 WEST PULLMAN | Unverified | - | - |
| 25-34-102-029-0000 | 306 E 134TH ST | Owned by City | - | RS-2 | 9 RIVERDALE | Unverified | - | - |
| 25-34-403-012-0000 | 649 E 134TH ST | Owned by City | - | RS-2 | 9 RIVERDALE | Unverified | - | - |
| 25-15-301-031-0000 | 10752 S MICHIGAN AVE | Owned by City | - | B3-2 | 9 ROSELAND | Unverified | - | - |
| 25-15-309-021-0000 | 10814 S MICHIGAN AVE | Owned by City | _ | B3-2 | 9 ROSELAND | Unverified | _ | _ |
| 25-15-310-002-0000 | 10805 S MICHIGAN AVE | Owned by City | _ | B3-2 | 9 ROSELAND | Unverified | _ | _ |
| | | | | | 9 CHATHAM | | | |
| 25-03-425-033-0000 | 9375 S BURNSIDE AVE | Owned by City | - | RS-3 | | Unverified | - | - |
| 25-28-219-004-0000 | 12109 S YALE AVE | Owned by City | - | RS-2 | 9 WEST PULLMAN | Unverified | - | - |
| 25-34-406-003-0000 | 13409 S CORLISS AVE | Owned by City | - | RS-2 | 9 RIVERDALE | Unverified | - | - |
| 25-27-111-011-0000 | 12002 S PRAIRIE AVE | Owned by City | - | RS-3 | 9 WEST PULLMAN | Unverified | = | - |
| 25-22-306-014-0000 | 339 E KENSINGTON AVE | Owned by City | - | B3-1 | 9 WEST PULLMAN | Unverified | - | - |
| 25-15-107-017-0000 | 10354 S WABASH AVE | Owned by City | - | RS-3 | 9 ROSELAND | Partially Verified | - | - |
| 25-27-112-020-0000 | 12008 S CALUMET AVE | Owned by City | - | RS-3 | 9 WEST PULLMAN | Unverified | - | - |
| 25-22-308-012-0000 | 119 E 116TH ST | Owned by City | _ | RS-3 | 9 WEST PULLMAN | Unverified | _ | _ |
| 25-22-314-036-0000 | 11738 S INDIANA AVE | Owned by City | _ | RS-3 | 9 WEST PULLMAN | Unverified | _ | _ |
| | | | | | | | | |
| 25-34-308-005-0000 | 13565 S INDIANA AVE | Owned by City | - | B3-1 | 9 RIVERDALE | Unverified | - | - |
| 25-22-109-009-0000 | 23 E 113TH ST | Owned by City | - | B3-2 | 9 ROSELAND | Unverified | - | - |
| 25-34-312-039-0000 | 300 E 137TH ST | Owned by City | - | RS-2 | 9 RIVERDALE | Unverified | = | - |
| 25-34-403-045-0000 | 712 E 134TH PL | Owned by City | - | RS-2 | 9 RIVERDALE | Unverified | - | - |
| 25-22-304-013-0000 | 125 E KENSINGTON AVE | Owned by City | - | RS-3 | 9 WEST PULLMAN | Unverified | - | - |
| 25-34-314-021-0000 | 549 E 134TH ST | Owned by City | - | M1-1 | 9 RIVERDALE | Unverified | _ | _ |
| 25-09-303-001-0000 | 9901 S LOWE AVE | Owned by City | _ | RS-2 | 9 WASHINGTON HEIGHTS | Unverified | _ | _ |
| 25-22-107-025-0000 | 11238 S EDBROOKE AVE | Owned by City | _ | B1-3 | 9 ROSELAND | Unverified | _ | |
| | | | - | | | | - | - |
| 25-27-115-019-0000 | 12048 S EDBROOKE AVE | Owned by City | - | RS-3 | 9 WEST PULLMAN | Unverified | - | - |
| 25-34-103-006-0000 | 13327 S CALUMET AVE | Owned by City | - | RS-2 | 9 RIVERDALE | Unverified | - | - |
| 25-34-406-014-0000 | 13404 S MARYLAND AVE | Owned by City | - | RS-2 | 9 RIVERDALE | Unverified | - | - |
| 25-34-305-009-0000 | 343 E 134TH PL | Owned by City | - | RS-2 | 9 RIVERDALE | Unverified | = | - |
| 25-15-303-012-0000 | 10725 S EDBROOKE AVE | Owned by City | - | RS-3 | 9 ROSELAND | Partially Verified | - | - |
| 25-34-312-009-0000 | 13725 S LEYDEN AVE | Owned by City | _ | B3-1 | 9 RIVERDALE | Partially Verified | _ | _ |
| | | | _ | RS-3 | 9 RIVERDALE | Unverified | | |
| 25-34-114-005-0000 | 13320 S ST LAWRENCE AVE | Owned by City | - | | | | - | - |
| 25-34-103-014-0000 | 13336 S DR MARTIN LUTHER KING JR DR | Owned by City | - | RS-2 | 9 RIVERDALE | Unverified | - | - |
| 25-34-403-008-0000 | 633 E 134TH ST | Owned by City | - | RS-2 | 9 RIVERDALE | Unverified | = | - |
| 25-34-403-007-0000 | 629 E 134TH ST | Owned by City | - | RS-2 | 9 RIVERDALE | Unverified | - | - |
| 25-22-306-077-0000 | 381 E KENSINGTON AVE | Owned by City | - | B3-1 | 9 WEST PULLMAN | Unverified | = | - |
| 25-15-301-024-0000 | 10728 S MICHIGAN AVE | Owned by City | _ | B3-2 | 9 ROSELAND | Unverified | - | - |
| 25-22-306-015-0000 | 341 E KENSINGTON AVE | Owned by City | _ | B3-1 | 9 WEST PULLMAN | Unverified | _ | _ |
| 25-34-407-010-0000 | 13431 S MARYLAND AVE | Owned by City | _ | RS-2 | 9 RIVERDALE | Unverified | _ | _ |
| | | | _ | RS-3 | | Unverified | | |
| 25-27-116-019-0000 | 12056 S INDIANA AVE 613 E 134TH ST | Owned by City | - | RS-2 | 9 WEST PULLMAN 9 RIVERDALE | | - | - |
| 25-34-403-003-0000 | | Owned by City | - | | | Unverified | - | - |
| 25-22-312-061-0000 | 11622 S FRONT AVE | Owned by City | - | M1-1 | 9 WEST PULLMAN | Partially Verified | - | - |
| 25-34-103-011-0000 | 13320 S DR MARTIN LUTHER KING JR DR | Owned by City | - | RS-2 | 9 RIVERDALE | Unverified | - | - |
| 25-27-111-012-0000 | 12006 S PRAIRIE AVE | Owned by City | - | RS-3 | 9 WEST PULLMAN | Unverified | - | - |
| 25-34-403-033-0000 | 628 E 134TH PL | Owned by City | - | RS-2 | 9 RIVERDALE | Unverified | - | - |
| 25-22-308-011-0000 | 117 E 116TH ST | Owned by City | - | RS-3 | 9 WEST PULLMAN | Unverified | - | - |
| 25-09-330-010-0000 | 446 W 102ND PL | Owned by City | - | RS-2 | 9 WASHINGTON HEIGHTS | Unverified | = | - |
| 25-22-321-045-0000 | 126 E 119TH ST | Owned by City | - | RS-3 | 9 WEST PULLMAN | Unverified | - | - |
| 25-27-116-018-0000 | 12054 S INDIANA AVE | Owned by City | _ | RS-3 | 9 WEST PULLMAN | Unverified | - | - |
| 25-22-307-006-0000 | 15 E 116TH ST | Owned by City | _ | RS-3 | 9 WEST PULLMAN | Unverified | = | _ |
| 25-34-111-012-0000 | 13258 S FORRESTVILLE AVE | Owned by City | _ | RS-3 | 9 RIVERDALE | Unverified | _ | _ |
| 25-15-302-011-0000 | 10739 S MICHIGAN AVE | Owned by City | _ | B3-2 | 9 ROSELAND | Unverified | _ | _ |
| 25-15-322-007-0000 | 11029 S MICHIGAN AVE | | _ | B1-3 | 9 ROSELAND | Unverified | | |
| | | Owned by City | - | | | | - | - |
| 25-34-112-008-0000 | 13236 S ST LAWRENCE AVE | Owned by City | - | RS-3 | 9 RIVERDALE | Partially Verified | - | - |
| 25-22-308-010-0000 | 115 E 116TH ST | Owned by City | - | B3-1 | 9 WEST PULLMAN | Unverified | - | - |
| 25-28-203-021-0000 | 11955 S YALE AVE | Owned by City | - | RS-3 | 9 WEST PULLMAN | Unverified | - | - |
| 25-22-317-014-0000 | 354 E 118TH ST | Owned by City | - | M1-1 | 9 WEST PULLMAN | Partially Verified | - | - |
| 25-22-107-032-0000 | 11227 S MICHIGAN AVE | Owned by City | - | B1-3 | 9 ROSELAND | Partially Verified | - | - |
| 25-15-310-040-0000 | 10809 S MICHIGAN AVE | Owned by City | - | B3-2 | | | | |
| 25-15-302-024-0000 | | Owned by City | | | | | - | - |
| | 10720 S EDBROOKE AVE 207 W 119TH ST | | | | 9 ROSELAND | Unverified | - | - |
| 25-28-203-008-0000 | | | | RS-3 | 9 ROSELAND 9 ROSELAND | Unverified Partially Verified | - | - |
| | | Owned by City | - | RS-3 RS-2 | 9 ROSELAND 9 ROSELAND 9 WEST PULLMAN | Unverified Partially Verified Unverified | - - | - |
| 25-34-404-015-0000 | 13420 S CORLISS AVE | Owned by City | - | RS-3 RS-2 RS-2 | 9 ROSELAND 9 ROSELAND 9 WEST PULLMAN 9 RIVERDALE | Unverified Partially Verified Unverified Unverified | - - - | |
| 25-22-319-008-0000 | 13420 S CORLISS AVE 11821 S MICHIGAN AVE | Owned by City Owned by City | - | RS-3 RS-2 RS-2 B3-2 | 9 ROSELAND 9 ROSELAND 9 WEST PULLMAN 9 RIVERDALE 9 WEST PULLMAN | Unverified Partially Verified Unverified Unverified Partially Verified | - - - - | - |
| 25-22-319-008-0000 25-10-308-013-0000 | 13420 S CORLISS AVE 11821 S MICHIGAN AVE 21 E 100TH ST | Owned by City Owned by City Owned by City | - - - | RS-3 RS-2 RS-2 B3-2 RS-3 | 9 ROSELAND 9 ROSELAND 9 WEST PULLMAN 9 RIVERDALE 9 WEST PULLMAN 9 ROSELAND | Unverified Partially Verified Unverified Unverified Partially Verified Partially Verified | - - - - - | - |
| 25-22-319-008-0000 | 13420 S CORLISS AVE 11821 S MICHIGAN AVE | Owned by City Owned by City | - | RS-3 RS-2 RS-2 B3-2 | 9 ROSELAND 9 ROSELAND 9 WEST PULLMAN 9 RIVERDALE 9 WEST PULLMAN | Unverified Partially Verified Unverified Unverified Partially Verified | | - - - - - |
| 25-22-319-008-0000 25-10-308-013-0000 | 13420 S CORLISS AVE 11821 S MICHIGAN AVE 21 E 100TH ST | Owned by City Owned by City Owned by City | - | RS-3 RS-2 RS-2 B3-2 RS-3 | 9 ROSELAND 9 ROSELAND 9 WEST PULLMAN 9 RIVERDALE 9 WEST PULLMAN 9 ROSELAND | Unverified Partially Verified Unverified Unverified Partially Verified Partially Verified | | - - - - - |
| 25-22-319-008-0000 25-10-308-013-0000 25-34-103-013-0000 25-34-312-066-0000 | 13420 S CORLISS AVE 11821 S MICHIGAN AVE 21 E 100TH ST 13330 S DR MARTIN LUTHER KING JR DR | Owned by City Owned by City Owned by City Owned by City Owned by City | - | RS-3 RS-2 RS-2 B3-2 RS-3 RS-2 | 9 ROSELAND 9 ROSELAND 9 WEST PULLMAN 9 RIVERDALE 9 WEST PULLMAN 9 ROSELAND 9 RIVERDALE 9 RIVERDALE | Unverified Partially Verified Unverified Unverified Partially Verified Partially Verified Unverified | - | |
| 25-22-319-008-0000 25-10-308-013-0000 25-34-103-013-0000 25-34-312-066-0000 25-34-312-015-0000 | 13420 S CORLISS AVE 11821 S MICHIGAN AVE 21 E 100TH ST 13330 S DR MARTIN LUTHER KING JR DR 13765 S LEYDEN AVE 13635 S INDIANA AVE | Owned by City Owned by City Owned by City Owned by City Owned by City Owned by City | - | RS-3 RS-2 RS-2 B3-2 RS-3 RS-2 B3-1 B3-1 | 9 ROSELAND 9 ROSELAND 9 WEST PULLMAN 9 RIVERDALE 9 WEST PULLMAN 9 RIVERDALE 9 ROSELAND 9 RIVERDALE 9 RIVERDALE | Unverified Partially Verified Unverified Unverified Partially Verified Partially Verified Unverified Unverified Unverified Unverified Unverified | | |
| 25-22-319-008-0000 25-10-308-013-0000 25-34-103-013-0000 25-34-312-066-0000 25-34-312-015-0000 25-34-316-019-0000 | 13420 S CORLISS AVE 11821 S MICHIGAN AVE 21 E 100TH ST 13330 S DR MARTIN LUTHER KING JR DR 13765 S LEYDEN AVE 13635 S INDIANA AVE 13320 S VERNON AVE | Owned by City Owned by City Owned by City Owned by City Owned by City Owned by City Owned by City | - | RS-3 RS-2 RS-2 B3-2 RS-3 RS-2 B3-1 B3-1 RS-3 | 9 ROSELAND 9 ROSELAND 9 WEST PULLMAN 9 RIVERDALE 9 WEST PULLMAN 9 ROSELAND 9 RIVERDALE 9 RIVERDALE 9 RIVERDALE 9 RIVERDALE 9 RIVERDALE | Unverified Partially Verified Unverified Unverified Partially Verified Partially Verified Unverified Partially Verified Unverified Unverified Unverified Unverified | | - |
| 25-22-319-008-0000 25-10-308-013-0000 25-34-10313-0000 25-34-312-066-0000 25-34-312-015-0000 25-34-116-019-0000 25-28-203-005-0000 | 13420 S CORLISS AVE 11821 S MICHIGAN AVE 21 E 100TH ST 13330 S DR MARTIN LUTHER KING JR DR 13765 S LEYDEN AVE 13635 S INDIANA AVE 13320 S VERNON AVE 215 W 119TH ST | Owned by City | - - - - - - | RS-3 RS-2 RS-2 B3-2 RS-3 RS-2 B3-1 B3-1 RS-3 B1-1 | 9 ROSELAND 9 ROSELAND 9 ROSELAND 9 WEST PULLMAN 9 RIVERDALE 9 WEST PULLMAN 9 ROSELAND 9 RIVERDALE 9 RIVERDALE 9 RIVERDALE 9 RIVERDALE 9 RIVERDALE 9 RIVERDALE 9 WEST PULLMAN | Unverified Partially Verified Unverified Unverified Partially Verified Partially Verified Unverified Unverified Unverified Unverified Unverified Unverified Unverified | | - |
| 25-22-319-008-0000 25-10-308-013-0000 25-34-103-013-0000 25-34-312-066-0000 25-34-312-015-0000 25-34-312-015-0000 25-34-315-015-0000 25-34-305-0000 25-34-305-0000 | 13420 S CORLISS AVE 11821 S MICHIGAN AVE 21 E 1007H S T 13330 S DR MARTIN LUTHER KING JR DR 13765 S LEYDEN AVE 13635 S INDIANA AVE 13320 S VERNON AVE 215 W 119TH ST 337 E 134TH PL | Owned by City Owned by City | - | RS-3 RS-2 RS-2 B3-2 RS-3 RS-2 B3-1 RS-3 B1-1 RS-2 | 9 ROSELAND 9 ROSELAND 9 WEST PULLMAN 9 RIVERDALE 9 WEST PULLMAN 9 RIVERDALE 9 RIVERDALE 9 RIVERDALE 9 RIVERDALE 9 RIVERDALE 9 RIVERDALE 9 WEST PULLMAN 9 RIVERDALE 9 WEST PULLMAN | Unverified Partially Verified Unverified Unverified Partially Verified Partially Verified Unverified Partially Verified Unverified Unverified Unverified Unverified Unverified Unverified Unverified Unverified | | - |
| 25-22-319-008-0000 25-10-308-013-0000 25-34-103-013-0000 25-34-312-066-0000 25-34-312-015-0000 25-34-116-019-0000 25-34-305-008-0000 25-34-305-008-0000 25-34-117-009-0000 | 13420 S CORLISS AVE 11821 S MICHIGAN AVE 21 E 10071H ST 13330 S DR MARTIN LUTHER KING JR DR 13765 S LEYDEN AVE 13363 S INDIANA AVE 13320 S VERNON AVE 215 W 1197H ST 337 E 1347H PL 12059 S INDIANA AVE | Owned by City Owned by City | - - - - - - | RS-3 RS-2 RS-2 B3-2 RS-3 RS-2 B3-1 B3-1 RS-3 B1-1 RS-2 RS-3 | 9 ROSELAND 9 ROSELAND 9 ROSELAND 9 WEST PULLMAN 9 RIVERDALE 9 WEST PULLMAN 9 ROSELAND 9 RIVERDALE 9 RIVERDALE 9 RIVERDALE 9 RIVERDALE 9 RIVERDALE 9 WEST PULLMAN 9 RIVERDALE 9 WEST PULLMAN | Unverified Partially Verified Unverified Unverified Partially Verified Partially Verified Unverified Partially Verified Unverified Unverified Unverified Unverified Unverified Unverified Unverified Unverified Unverified | | - |
| 25-22-319-008-0000 25-10-308-013-0000 25-34-103-013-0000 25-34-312-066-0000 25-34-312-015-0000 25-34-312-015-0000 25-34-315-015-0000 25-34-305-0000 25-34-305-0000 | 13420 S CORLISS AVE 11821 S MICHIGAN AVE 21 E 1007H S T 13330 S DR MARTIN LUTHER KING JR DR 13765 S LEYDEN AVE 13635 S INDIANA AVE 13320 S VERNON AVE 215 W 119TH ST 337 E 134TH PL | Owned by City Owned by City | - - - - - - | RS-3 RS-2 RS-2 B3-2 RS-3 RS-2 B3-1 RS-3 B1-1 RS-2 | 9 ROSELAND 9 ROSELAND 9 WEST PULLMAN 9 RIVERDALE 9 WEST PULLMAN 9 RIVERDALE 9 RIVERDALE 9 RIVERDALE 9 RIVERDALE 9 RIVERDALE 9 RIVERDALE 9 WEST PULLMAN 9 RIVERDALE 9 WEST PULLMAN | Unverified Partially Verified Unverified Unverified Partially Verified Partially Verified Unverified Partially Verified Unverified Unverified Unverified Unverified Unverified Unverified Unverified Unverified | | - |
| 25-22-319-008-0000 25-10-308-013-0000 25-34-103-013-0000 25-34-312-066-0000 25-34-312-015-0000 25-34-116-019-0000 25-34-305-008-0000 25-34-305-008-0000 25-34-117-009-0000 | 13420 S CORLISS AVE 11821 S MICHIGAN AVE 21 E 10071H ST 13330 S DR MARTIN LUTHER KING JR DR 13765 S LEYDEN AVE 13363 S INDIANA AVE 13320 S VERNON AVE 215 W 1197H ST 337 E 1347H PL 12059 S INDIANA AVE | Owned by City Owned by City | - - - - - - | RS-3 RS-2 RS-2 B3-2 RS-3 RS-2 B3-1 B3-1 RS-3 B1-1 RS-2 RS-3 | 9 ROSELAND 9 ROSELAND 9 ROSELAND 9 WEST PULLMAN 9 RIVERDALE 9 WEST PULLMAN 9 ROSELAND 9 RIVERDALE 9 RIVERDALE 9 RIVERDALE 9 RIVERDALE 9 RIVERDALE 9 WEST PULLMAN 9 RIVERDALE 9 WEST PULLMAN | Unverified Partially Verified Unverified Unverified Partially Verified Partially Verified Unverified Partially Verified Unverified Unverified Unverified Unverified Unverified Unverified Unverified Unverified Unverified | | |
| 25-22-319-008-0000 25-10-308-013-0000 25-34-131-013-0000 25-34-312-015-0000 25-34-312-015-0000 25-34-312-015-0000 25-28-203-005-0000 25-34-305-008-0000 25-32-117-009-0000 25-22-120-019-0000 | 13420 S CORLISS AVE 11821 S MICHIGAN AVE 21 E 100TH ST 13330 S DR MARTIN LUTHER KING JR DR 13765 S LEYDEN AVE 13635 S INDIANA AVE 13320 S VERNON AVE 215 W 119TH ST 337 E 134TH PL 12059 S INDIANA AVE 28 E 119TH ST | Owned by City Owned by City | - - - - - - | RS-3 RS-2 RS-2 RS-3 RS-2 B3-1 B3-1 RS-3 B1-1 RS-2 RS-3 RS-3 | 9 ROSELAND 9 ROSELAND 9 ROSELAND 9 RIVERDALE 9 WEST PULLMAN 9 ROSELAND 9 RIVERDALE 9 RIVERDALE 9 RIVERDALE 9 RIVERDALE 9 RIVERDALE 9 RIVERDALE 9 WEST PULLMAN 9 RIVERDALE 9 WEST PULLMAN 9 WEST PULLMAN | Unverified Partially Verified Unverified Unverified Partially Verified Partially Verified Unverified Partially Verified Unverified Unverified Unverified Unverified Unverified Unverified Unverified Unverified Unverified | | - |
| 25-22-319-008-0000 25-10-308-013-0000 25-34-103-013-0000 25-34-312-066-0000 25-34-312-015-0000 25-34-316-019-0000 25-28-203-005-0000 25-27-117-009-0000 25-22-320-019-0000 25-22-310-005-0000 25-22-310-005-0000 | 13420 S CORLISS AVE 11821 S MICHIGAN AVE 21 E 10071H ST 13330 S DR MARTIN LUTHER KING JR DR 13765 S LEYDEN AVE 13363 S INDIANA AVE 13320 S VERNON AVE 215 W 1197H ST 337 E 1347H PL 12059 S INDIANA AVE 28 E 1197H ST 15 E 1137H J 188 E KENSINGTON AVE | Owned by City Owned by City | - - - - - - | RS-3 RS-2 RS-2 B3-2 RS-3 RS-2 B3-1 B3-1 RS-3 B1-1 RS-2 RS-3 RS-3 RS-3 RS-3 RS-3 | 9 ROSELAND 9 ROSELAND 9 WEST PULLMAN 9 RIVERDALE 9 WEST PULLMAN 9 ROSELAND 9 RIVERDALE 9 RIVERDALE 9 RIVERDALE 9 RIVERDALE 9 RIVERDALE 9 WEST PULLMAN 9 WEST PULLMAN 9 WEST PULLMAN 9 WEST PULLMAN 9 ROSELAND 9 WEST PULLMAN | Unverified Partially Verified Unverified Unverified Partially Verified Partially Verified Unverified Partially Verified Unverified | | |
| 25-22-319-008-0000 25-10-308-013-0000 25-34-312-013-0000 25-34-312-015-0000 25-34-312-015-0000 25-34-312-015-0000 25-28-203-005-0000 25-28-203-005-0000 25-22-110-005-0000 25-22-210-005-0000 25-22-306-0000 25-22-306-0000 | 13420 S CORLISS AVE 11821 S MICHIGAN AVE 21 E 100TH ST 13330 S DR MARTIN LUTHER KING JR DR 13765 S LEYDEN AVE 13363 S INDIANA AVE 13320 S VERNON AVE 215 W 119TH ST 337 E 134TH PL 12059 S INDIANA AVE 28 E 119TH ST 15 E 113TH PL 338 E KENSINGTON AVE 373 E KENSINGTON AVE | Owned by City | - - - - - - | RS-3 RS-2 RS-2 RS-3 RS-2 RS-3 RS-1 RS-3 B1-1 RS-3 RS-2 RS-3 RS-3 RS-3 RS-3 RS-1 RS-1 | 9 ROSELAND 9 ROSELAND 9 WEST PULLMAN 9 RIVERDALE 9 WEST PULLMAN 9 ROSELAND 9 ROSELAND 9 RIVERDALE 9 RIVERDALE 9 RIVERDALE 9 RIVERDALE 9 WEST PULLMAN | Unverified Partially Verified Unverified Unverified Partially Verified Unverified Partially Verified Unverified Partially Verified Partially Verified | | |
| 25-22-319-008-0000 25-10-308-013-0000 25-34-310-30000 25-34-312-015-0000 25-34-312-015-0000 25-34-312-015-0000 25-32-30-005-0000 25-32-30-005-0000 25-22-310-005-0000 25-22-310-015-0000 25-22-310-015-0000 25-22-310-015-0000 25-22-310-0000 25-22-303-067-0000 25-22-303-067-0000 25-09-330-020-0000 | 13420 S CORLISS AVE 11821 S MICHIGAN AVE 21 E 1007H ST 13330 S DR MARTIN LUTHER KING JR DR 13765 S LEYDEN AVE 13635 S INDIANA AVE 13320 S VERNON AVE 215 W 119TH ST 137 E 134TH PL 12059 S INDIANA AVE 28 E 119TH ST 15 E 113TH PL 1888 E KENSINGTON AVE 1737 E KENSINGTON AVE 1737 E KENSINGTON AVE 10204 S EGGLESTON AVE | Owned by City | - - - - - - | RS-3 RS-2 RS-2 RS-2 RS-3 RS-3 RS-1 RS-3 B1-1 RS-3 RS-3 RS-3 RS-3 RS-3 RS-3 RS-3 RS-3 | 9 ROSELAND 9 ROSELAND 9 WEST PULLMAN 9 RIVERDALE 9 WEST PULLMAN 9 RIVERDALE 9 WEST PULLMAN | Unverified Partially Verified Unverified Unverified Unverified Partially Verified Unverified Partially Verified Unverified | | |
| 25-22-319-008-0000 25-10-308-013-0000 25-34-130-013-0000 25-34-312-066-0000 25-34-312-015-0000 25-34-312-015-0000 25-32-3005-0000 25-32-317-009-0000 25-22-310-009-0000 25-22-310-009-0000 25-22-306-07-0000 25-22-306-07-0000 25-22-306-07-0000 25-09-330-0020-0000 25-34-403-050-0000 | 13420 S CORLISS AVE 11821 S MICHIGAN AVE 21 E 10071H ST 13330 S DR MARTIN LUTHER KING JR DR 13765 S LEYDEN AVE 13320 S VERNON AVE 215 W 11971H ST 337 E 13471H PL 12059 S INDIANA AVE 28 E 11971H ST 15 E 11371H PL 388 E KENSINGTON AVE 373 E KENSINGTON AVE 374 E KENSINGTON AVE 1720 E 13471H PL | Owned by City | - - - - - - | RS-3 RS-2 RS-2 RS-2 RS-3 RS-3 RS-1 B3-1 RS-3 RS-2 RS-3 RS-3 RS-3 RS-3 RS-3 RS-1 RS-3 RS-2 RS-3 RS-2 | 9 ROSELAND 9 ROSELAND 9 ROSELAND 9 WEST PULLMAN 9 RIVERDALE 9 WEST PULLMAN 9 ROSELAND 9 RIVERDALE 9 RIVERDALE 9 RIVERDALE 9 RIVERDALE 9 RIVERDALE 9 WEST PULLMAN 9 WASHINGTON HEIGHTS 9 RIVERDALE | Unverified Partially Verified Unverified Unverified Partially Verified Partially Verified Unverified | | |
| 25-22-319-008-0000 25-10-308-013-0000 25-34-312-013-0000 25-34-312-015-0000 25-34-312-015-0000 25-34-312-015-0000 25-34-305-008-0000 25-32-317-009-0000 25-22-320-019-0000 25-22-310-005-0000 25-22-310-005-0000 25-22-306-027-0000 25-32-306-00000 25-34-408-005-00000 25-34-408-005-00000 | 13420 S CORLISS AVE 11821 S MICHIGAN AVE 21 E 100TH ST 13330 S DR MARTIN LUTHER KING JR DR 13765 S LEYDEN AVE 13363 S INDIANA AVE 13320 S VERNON AVE 215 W 119TH ST 337 E 134TH PL 12059 S INDIANA AVE 28 E 119TH ST 15 E 113TH PL 388 E KENSINGTON AVE 373 E KENSINGTON AVE 10204 S EGGLESTON AVE 1322 E 134TH PL 1923 E 134TH ST | Owned by City | - - - - - - | RS-3 RS-2 RS-2 RS-3 RS-2 RS-3 RS-3 B1-1 RS-3 RS-3 RS-3 RS-3 RS-3 RS-1 RS-2 RS-2 RS-2 | 9 ROSELAND 9 ROSELAND 9 WEST PULLMAN 9 RIVERDALE 9 WEST PULLMAN 9 RIVERDALE 9 WEST PULLMAN 9 RIVERDALE 9 WEST PULLMAN | Unverified Partially Verified Unverified Unverified Partially Verified Partially Verified Unverified | | |
| 25-22-319-008-0000 25-10-308-013-0000 25-34-312-013-0000 25-34-312-015-0000 25-34-312-015-0000 25-34-312-015-0000 25-34-305-008-0000 25-22-300-05-0000 25-22-320-019-0000 25-22-320-019-0000 25-22-300-057-0000 25-22-303-067-0000 25-22-303-067-0000 25-32-34-03-050-0000 25-34-403-050-0000 25-34-403-050-0000 25-34-408-005-0000 25-34-408-005-0000 25-34-408-005-0000 | 13420 \$ CORLISS AVE 11821 \$ MICHIGAN AVE 21 £ 1007H \$T 13330 \$ DR MARTIN LUTHER KING JR DR 13765 \$ LEYDEN AVE 13363 \$ SINDIANA AVE 13320 \$ VERNON AVE 215 W 119TH \$T 12059 \$ INDIANA AVE 28 £ 119TH \$T 15 £ 113TH PL 1388 £ KENSINGTON AVE 1732 £ RENSINGTON AVE 1732 £ 134TH PL 1732 \$ E SEGLESTON AVE 1732 £ 134TH PL 1733 £ 134TH PL 1734 \$ E SEGLESTON AVE 1734 \$ E SEGLESTON AVE 1735 \$ E SEGLESTON AVE 1736 \$ E SEGLESTON AVE 1737 \$ E SEGLESTON AVE 1738 \$ E SEGLESTON AVE 1739 \$ E SEGLESTON AVE 1731 \$ E SEGLESTON AVE 1732 \$ E SEGLESTON AVE 1732 \$ E SEGLESTON AVE 1733 \$ C SORUSS AVE | Owned by City | - - - - - - | RS-3 RS-2 RS-2 RS-2 RS-3 RS-2 RS-3 RS-1 RS-3 RS-1 RS-3 RS-3 RS-3 RS-3 RS-3 RS-3 RS-3 RS-3 | 9 ROSELAND 9 ROSELAND 9 WEST PULLMAN 9 RIVERDALE 9 WEST PULLMAN 9 ROSELAND 9 RIVERDALE 9 WEST PULLMAN | Unverified Partially Verified Unverified Unverified Unverified Partially Verified Partially Verified Unverified | | |
| 25-22-319-008-0000 25-10-308-013-0000 25-34-312-013-0000 25-34-312-015-0000 25-34-312-015-0000 25-34-312-015-0000 25-34-305-008-0000 25-32-317-009-0000 25-22-320-019-0000 25-22-310-005-0000 25-22-310-005-0000 25-22-306-027-0000 25-32-306-00000 25-34-408-005-00000 25-34-408-005-00000 | 13420 S CORLISS AVE 11821 S MICHIGAN AVE 21 E 100TH ST 13330 S DR MARTIN LUTHER KING JR DR 13765 S LEYDEN AVE 13363 S INDIANA AVE 13320 S VERNON AVE 215 W 119TH ST 337 E 134TH PL 12059 S INDIANA AVE 28 E 119TH ST 15 E 113TH PL 388 E KENSINGTON AVE 373 E KENSINGTON AVE 10204 S EGGLESTON AVE 1322 E 134TH PL 1923 E 134TH ST | Owned by City | - - - - - - | RS-3 RS-2 RS-2 RS-3 RS-2 RS-3 RS-3 RS-3 RS-3 RS-3 RS-3 RS-3 RS-3 | 9 ROSELAND 9 ROSELAND 9 ROSELAND 9 WEST PULLMAN 9 RIVERDALE 9 WEST PULLMAN 9 ROSELAND 9 RIVERDALE 9 RIVERDALE 9 RIVERDALE 9 RIVERDALE 9 RIVERDALE 9 WEST PULLMAN 9 WASHINGTON HEIGHTS 9 RIVERDALE 9 RIVERDALE | Unverified Partially Verified Unverified Unverified Partially Verified Partially Verified Unverified | | |
| 25-22-319-008-0000 25-10-308-013-0000 25-34-312-013-0000 25-34-312-015-0000 25-34-312-015-0000 25-34-312-015-0000 25-34-305-008-0000 25-22-300-05-0000 25-22-320-019-0000 25-22-320-019-0000 25-22-300-057-0000 25-22-303-067-0000 25-22-303-067-0000 25-32-34-03-050-0000 25-34-403-050-0000 25-34-403-050-0000 25-34-408-005-0000 25-34-408-005-0000 25-34-408-005-0000 | 13420 \$ CORLISS AVE 11821 \$ MICHIGAN AVE 21 £ 1007H \$T 13330 \$ DR MARTIN LUTHER KING JR DR 13765 \$ LEYDEN AVE 13363 \$ SINDIANA AVE 13320 \$ VERNON AVE 215 W 119TH \$T 12059 \$ INDIANA AVE 28 £ 119TH \$T 15 £ 113TH PL 1388 £ KENSINGTON AVE 1732 £ RENSINGTON AVE 1732 £ 134TH PL 1732 \$ E SEGLESTON AVE 1732 £ 134TH PL 1733 £ 134TH PL 1734 \$ E SEGLESTON AVE 1734 \$ E SEGLESTON AVE 1735 \$ E SEGLESTON AVE 1736 \$ E SEGLESTON AVE 1737 \$ E SEGLESTON AVE 1738 \$ E SEGLESTON AVE 1739 \$ E SEGLESTON AVE 1731 \$ E SEGLESTON AVE 1732 \$ E SEGLESTON AVE 1732 \$ E SEGLESTON AVE 1733 \$ C SORUSS AVE | Owned by City | - - - - - - | RS-3 RS-2 RS-2 RS-2 RS-3 RS-2 RS-3 RS-1 RS-3 RS-1 RS-3 RS-3 RS-3 RS-3 RS-3 RS-3 RS-3 RS-3 | 9 ROSELAND 9 ROSELAND 9 WEST PULLMAN 9 RIVERDALE 9 WEST PULLMAN 9 ROSELAND 9 RIVERDALE 9 WEST PULLMAN | Unverified Partially Verified Unverified Unverified Unverified Partially Verified Partially Verified Unverified | | |
| 25-22-319-008-0000 25-10-308-013-0000 25-34-130-013-0000 25-34-312-066-0000 25-34-312-015-0000 25-34-312-015-0000 25-38-03-005-0000 25-32-171-7009-0000 25-22-310-005-0000 25-22-310-005-0000 25-22-310-005-0000 25-22-310-005-0000 25-34-408-005-0000 25-34-408-005-0000 25-34-408-005-0000 25-34-408-005-0000 25-34-408-005-0000 | 13420 S CORLISS AVE 11821 S MICHIGAN AVE 21 E 10071H ST 13330 S DR MARTIN LUTHER KING JR DR 13765 S LEYDEN AVE 13320 S VERNON AVE 215 W 11971H ST 337 E 13471H PL 12059 S INDIANA AVE 28 E 11971H ST 15 E 11371H PL 388 E KENSINGTON AVE 373 E KENSINGTON AVE 732 E 13471H PL 238 E 13471H ST 13437 S CORLISS AVE 13437 S CORLISS AVE 13437 S CORLISS AVE | Owned by City | - - - - - - | RS-3 RS-2 RS-2 RS-3 RS-2 RS-3 RS-3 RS-3 RS-3 RS-3 RS-3 RS-3 RS-3 | 9 ROSELAND 9 ROSELAND 9 ROSELAND 9 WEST PULLMAN 9 RIVERDALE 9 WEST PULLMAN 9 ROSELAND 9 RIVERDALE 9 RIVERDALE 9 RIVERDALE 9 RIVERDALE 9 RIVERDALE 9 WEST PULLMAN 9 WASHINGTON HEIGHTS 9 RIVERDALE 9 RIVERDALE | Unverified Partially Verified Unverified Unverified Partially Verified Partially Verified Unverified | | |
| 25-22-319-008-0000 25-10-308-013-0000 25-34-312-013-0000 25-34-312-015-0000 25-34-312-015-0000 25-34-312-015-0000 25-34-305-008-0000 25-32-317-009-0000 25-22-320-019-0000 25-22-310-005-0000 25-22-310-005-0000 25-22-306-027-0000 25-34-408-005-0000 25-34-408-005-0000 25-34-408-010-0000 25-34-408-010-0000 25-34-408-010-0000 25-34-4108-010-0000 25-34-4108-010-0000 25-34-4108-010-0000 25-34-4108-010-0000 25-34-4108-010-0000 25-34-4108-010-0000 25-34-4108-010-0000 | 13420 S CORLISS AVE 11821 S MICHIGAN AVE 21 E 100TH ST 13330 S DR MARTIN LUTHER KING JR DR 13765 S LEYDEN AVE 13635 S INDIANA AVE 13320 S VERNON AVE 13520 S VERNON AVE 215 W 119TH ST 337 E 134TH PL 12059 S INDIANA AVE 28 E 119TH ST 15 E 113TH PL 388 E KENSINGTON AVE 973 E KENSINGTON AVE 10204 S EGGLESTON AVE 732 E 134TH PL 12437 S CORLISS AVE 13326 S DR MARTIN LUTHER KING JR DR 35 E 18TH ST | Owned by City | | RS-3 RS-2 RS-2 RS-3 RS-2 RS-3 RS-3 B1-1 RS-3 RS-3 RS-3 B3-1 RS-3 RS-3 RS-3 RS-2 RS-2 RS-2 | 9 ROSELAND 9 ROSELAND 9 WEST PULLMAN 9 RIVERDALE 9 WEST PULLMAN 9 RIVERDALE 9 WEST PULLMAN 9 RIVERDALE 9 RIVERDALE 9 RIVERDALE 9 RIVERDALE | Unverified Partially Verified Unverified Unverified Partially Verified Partially Verified Unverified | | |
| 25-22-319-008-0000 25-10-308-013-0000 25-34-130-013-0000 25-34-312-015-0000 25-34-312-015-0000 25-34-312-015-0000 25-34-315-005-0000 25-34-305-008-0000 25-22-117-009-0000 25-22-310-007-0000 25-22-310-007-0000 25-22-306-07-0000 25-34-408-005-0000 25-34-408-005-0000 25-34-408-005-0000 25-34-408-005-0000 25-34-408-005-0000 25-34-408-005-0000 25-34-408-005-0000 25-34-408-005-0000 25-34-408-005-0000 25-34-408-005-0000 25-34-408-005-0000 25-34-314-005-0000 25-34-314-005-0000 | 13420 S CORLISS AVE 11821 S MICHIGAN AVE 21 E 10071H ST 13330 S DR MARTIN LUTHER KING JR DR 13765 S LEYDEN AVE 13320 S VERNON AVE 215 W 11971H ST 337 E 13471H PL 12059 S INDIANA AVE 28 E 11971H ST 15 E 11371H PL 388 E KENSINGTON AVE 373 E KENSINGTON AVE 373 E KENSINGTON AVE 1324 S E 13471H PL 238 E 13471H ST 13437 S CORLISS AVE 13326 S DR MARTIN LUTHER KING JR DR 35 E LIBTH ST 35 E LIBTH ST 15725 S INDIANA AVE 544 E 13471H PL | Owned by City | | RS-3 RS-2 RS-2 RS-3 RS-2 RS-3 RS-3 B1-1 RS-2 RS-3 RS-3 RS-3 RS-3 RS-1 RS-2 RS-2 RS-2 RS-2 RS-2 RS-2 RS-2 RS-2 | 9 ROSELAND 9 ROSELAND 9 ROSELAND 9 WEST PULLMAN 9 RIVERDALE 9 WEST PULLMAN 9 ROSELAND 9 RIVERDALE 9 RIVERDALE 9 RIVERDALE 9 RIVERDALE 9 RIVERDALE 9 WEST PULLMAN 9 ROSELAND 9 RIVERDALE 9 WEST PULLMAN 9 WEST PULLMAN | Unverified Partially Verified Unverified Unverified Unverified Partially Verified Unverified | | |
| 25-22-319-008-0000 25-10-308-013-0000 25-34-312-013-0000 25-34-312-015-0000 25-34-312-015-0000 25-34-312-015-0000 25-34-305-008-0000 25-32-310-0000 25-22-3009-0000 25-22-310-0000 25-22-310-0000 25-22-310-0000 25-22-310-0000 25-34-408-010-0000 25-34-408-010-0000 25-34-408-010-0000 25-34-408-010-0000 25-34-408-010-0000 25-34-408-010-0000 25-34-408-010-0000 25-34-4045-0000 25-34-41045-0000 25-34-4102-00000 25-34-4102-00000 25-34-4102-00000 | 13420 S CORLISS AVE 11821 S MICHIGAN AVE 21 E 100TH ST 13330 S DR MARTIN LUTHER KING JR DR 13765 S LEYDEN AVE 13635 S INDIANA AVE 13635 S INDIANA AVE 1315 W 119TH ST 337 E 134TH PL 12059 S INDIANA AVE 28 E 119TH ST 15 E 113TH PL 388 E KENSINGTON AVE 10204 S EGGLESTON AVE 10204 S EGGLESTON AVE 1321 S T S S S S S S S S S S S S S S S S S | Owned by City | | RS-3 RS-2 RS-2 RS-3 RS-2 RS-3 RS-3 B1-1 RS-3 RS-3 RS-3 B3-1 RS-3 RS-3 RS-3 RS-2 RS-2 RS-2 RS-2 | 9 ROSELAND 9 ROSELAND 9 ROSELAND 9 WEST PULLMAN 9 RIVERDALE 9 WEST PULLMAN 9 RIVERDALE 9 WEST PULLMAN 9 RIVERDALE 9 WEST PULLMAN 9 RIVERDALE 9 RIVERDALE 9 RIVERDALE 9 RIVERDALE 9 RIVERDALE 9 WEST PULLMAN 9 WEST PULLMAN 9 WEST PULLMAN | Unverified Partially Verified Unverified Unverified Unverified Partially Verified Unverified | | |
| 25-22-319-008-0000 25-10-308-013-0000 25-34-312-015-0000 25-34-312-015-0000 25-34-312-015-0000 25-34-312-015-0000 25-32-3008-0000 25-22-3008-0000 25-22-300-0000 25-22-300-0000 25-22-300-0000 25-22-300-0000 25-22-300-0000 25-32-30-0000 25-32-30-0000 25-32-30-0000 25-32-30-0000 25-32-30-0000 25-32-30-0000 25-34-408-005-0000 25-34-408-005-0000 25-34-408-005-0000 25-34-314-03-0000 25-32-318-016-0000 25-32-318-016-0000 25-32-318-016-0000 25-32-318-016-0000 25-32-318-016-0000 25-32-318-016-0000 25-32-318-016-0000 25-32-318-016-0000 | 13420 \$ CORLISS AVE 11821 \$ MICHIGAN AVE 21 £ 1007H \$T 13330 \$ DR MARTIN LUTHER KING JR DR 13765 \$ LEYDEN AVE 13635 \$ INDIANA AVE 13320 \$ VERNON AVE 215 W 119TH \$T 12059 \$ INDIANA AVE 28 £ 119TH \$T 15 £ 113TH PL 1285 \$ KENSINGTON AVE 273 £ KENSINGTON AVE 10204 \$ EGGLESTON AVE 10204 \$ EGGLESTON AVE 1326 \$ DR MARTIN LUTHER KING JR DR 134TH \$T 11752 \$ INDIANA AVE 44 £ 134TH \$T 11752 \$ INDIANA AVE 44 £ 134TH \$T 11752 \$ PRAIRE AVE 4337 \$ PRAIRE AVE | Owned by City | | RS-3 RS-2 RS-2 RS-3 RS-2 RS-3 RS-3 B1-1 RS-3 B1-1 RS-2 RS-3 RS-3 RS-3 RS-3 RS-2 RS-2 RS-2 RS-2 RS-2 RS-2 RS-2 RS-3 | 9 ROSELAND 9 ROSELAND 9 ROSELAND 9 WEST PULLMAN 9 RIVERDALE 9 WEST PULLMAN 9 ROSELAND 9 RIVERDALE 9 RIVERDALE 9 RIVERDALE 9 RIVERDALE 9 RIVERDALE 9 RIVERDALE 9 WEST PULLMAN 9 WASHINGTON HEIGHTS 9 RIVERDALE 9 RIVERDALE 9 RIVERDALE 9 RIVERDALE 9 RIVERDALE 9 WEST PULLMAN 9 WEST PULLMAN 9 WEST PULLMAN 9 WEST PULLMAN 9 RIVERDALE 9 RIVERDALE 9 RIVERDALE 9 WEST PULLMAN 9 RIVERDALE | Unverified Partially Verified Unverified Unverified Unverified Partially Verified Partially Verified Unverified | | |
| 25-22-319-008-0000 25-10-308-013-00000 25-34-130-013-00000 25-34-312-015-00000 25-34-312-015-00000 25-34-312-015-00000 25-34-315-005-00000 25-34-305-008-00000 25-22-310-0000000 25-22-310-00000000000000000000000000000000 | 13420 S CORLISS AVE 11821 S MICHIGAN AVE 21 E 10071H ST 13330 S DR MARTIN LUTHER KING JR DR 13765 S LEYDEN AVE 13320 S VERNON AVE 215 W 11971H ST 337 E 13471H PL 12059 S INDIANA AVE 28 E 11971H ST 15 E 11371H PL 388 E KENSINGTON AVE 373 E KENSINGTON AVE 4732 E 13471H PL 12024 S EGGLESTON AVE 1324 E 13471H ST 1325 C SORUISS AVE 13326 S DR MARTIN LUTHER KING JR DR 35 E ILBTH ST 15725 S INDIANA AVE 544 E 13471H PL 13337 S PRAIRIE AVE 544 E 13471H PL 13337 S PRAIRIE AVE 13408 S MARYLAND AVE 209 W 11971H ST | Owned by City | | RS-3 RS-2 RS-2 RS-3 RS-2 RS-3 RS-3 B1-1 RS-2 RS-3 RS-3 RS-3 RS-3 RS-1 RS-2 RS-2 RS-2 RS-2 RS-2 RS-2 RS-2 RS-2 | 9 ROSELAND 9 ROSELAND 9 ROSELAND 9 WEST PULLMAN 9 RIVERDALE 9 WEST PULLMAN 9 ROSELAND 9 RIVERDALE 9 RIVERDALE 9 RIVERDALE 9 RIVERDALE 9 RIVERDALE 9 WEST PULLMAN 9 ROSELAND 9 RIVERDALE | Unverified Partially Verified Unverified Unverified Unverified Partially Verified Unverified | | |
| 25-22-319-008-000 25-10-308-013-0000 25-34-312-013-0000 25-34-312-015-0000 25-34-312-015-0000 25-34-312-015-0000 25-34-305-008-0000 25-32-310-0000 25-22-3005-0000 25-22-310-0000 25-22-310-0000 25-22-310-0000 25-22-310-0000 25-22-310-0000 25-34-408-010-0000 25-34-408-010-0000 25-34-408-010-0000 25-34-408-010-0000 25-34-408-010-0000 25-34-408-0000 25-34-408-0000 25-34-408-00000 25-34-408-00000 25-34-408-00000 25-34-408-00000 25-34-408-00000 25-34-308-000000 25-34-308-00000000000000000000000000000000 | 13420 S CORLISS AVE 11821 S MICHIGAN AVE 21 E 1007H ST 13330 S DR MARTIN LUTHER KING JR DR 13765 S LEYDEN AVE 13635 S INDIANA AVE 13320 S VERNON AVE 13320 S VERNON AVE 215 W 1197H ST 337 E 1347H PL 12059 S INDIANA AVE 28 E 1197H ST 15 E 1137H PL 388 E KENSINGTON AVE 973 E KENSINGTON AVE 10204 S EGGLESTON AVE 732 E 1347H PL 1932 S T S S S DR MARTIN LUTHER KING JR DR 35 E 1187H S T 13437 S CORLISS AVE 13326 S DR MARTIN LUTHER KING JR DR 35 E 1187H S T 11752 S INDIANA AVE 544 E 1347H PL 13337 S PRAIRIE AVE 13408 S MARYLAND AVE 13408 S MARYLAND AVE 00 W 1197H ST 13430 S MARYLAND AVE | Owned by City | | RS-3 RS-2 RS-2 RS-3 RS-2 RS-3 B3-1 RS-3 B1-1 RS-3 RS-3 B3-1 B3-1 RS-2 RS-2 RS-2 RS-2 RS-2 RS-2 RS-3 RS-3 RS-3 RS-3 RS-2 RS-2 RS-2 RS-2 RS-2 RS-2 RS-2 RS-2 | 9 ROSELAND 9 ROSELAND 9 ROSELAND 9 WEST PULLMAN 9 RIVERDALE 9 WEST PULLMAN 9 RIVERDALE 9 WEST PULLMAN 9 RIVERDALE | Unverified Partially Verified Unverified Unverified Unverified Partially Verified Unverified | | |
| 25-22-319-008-0000 25-10-308-013-0000 25-34-312-015-0000 25-34-312-015-0000 25-34-312-015-0000 25-34-312-015-0000 25-34-305-008-0000 25-27-117-009-0000 25-22-300-019-0000 25-22-300-0000 25-22-300-0000 25-22-300-0000 25-34-408-005-0000 25-34-408-005-0000 25-34-408-005-0000 25-34-408-005-0000 25-34-408-005-0000 25-34-408-005-0000 25-34-408-005-0000 25-34-314-015-0000 25-34-314-015-0000 25-34-314-015-0000 25-34-314-015-0000 25-34-314-015-0000 25-34-316-015-0000 25-34-316-015-0000 25-34-316-015-0000 25-34-316-015-0000 25-34-316-015-0000 25-34-316-015-0000 25-34-316-015-0000 25-34-316-015-0000 25-34-316-015-0000 25-34-316-015-0000 25-34-316-015-0000 25-34-316-015-0000 25-34-316-015-0000 25-34-316-015-0000 25-34-316-015-0000 | 13420 \$ CORLISS AVE 11821 \$ MICHIGAN AVE 21 £ 1007H \$ T 13330 \$ DR MARTIN LUTHER KING JR DR 13765 \$ LEYDEN AVE 13363 \$ SINDIANA AVE 13320 \$ VERNON AVE 215 W 1197H \$ T 12059 \$ INDIANA AVE 28 £ 1197H \$ T 15 £ 1137H PL 12059 \$ INDIANA AVE 28 £ 1197H \$ T 15 £ 1137H PL 188 £ KENSINGTON AVE 10204 \$ EGGLESTON AVE 10204 \$ EGGLESTON AVE 13226 \$ JATH PL 13437 \$ CORLISS AVE 13347 \$ SORULS AVE 13347 \$ SORULS AVE 13348 \$ DR MARTIN LUTHER KING JR DR 1341 \$ E 1137H PL 13337 \$ PRAIRIE AVE 13448 \$ MARTIAND AVE 244 £ 1347H PL 13337 \$ PRAIRIE AVE 13408 \$ MARTIAND AVE 209 W 1197H \$ T 14340 \$ S MARYLAND AVE 219 W 1197H \$ T | Owned by City | | RS-3 RS-2 RS-2 RS-3 RS-2 RS-3 RS-3 B1-1 RS-3 RS-3 RS-3 RS-3 RS-3 RS-2 RS-2 RS-2 RS-2 RS-2 RS-2 RS-2 RS-3 RS-3 RS-3 RS-3 RS-3 RS-3 RS-2 RS-2 RS-2 RS-2 RS-2 RS-2 RS-2 RS-2 | 9 ROSELAND 9 ROSELAND 9 ROSELAND 9 WEST PULLMAN 9 RIVERDALE 9 WEST PULLMAN 9 ROSELAND 9 RIVERDALE 9 RIVERDALE 9 RIVERDALE 9 RIVERDALE 9 RIVERDALE 9 RIVERDALE 9 WEST PULLMAN 9 ROSELAND 9 WEST PULLMAN 9 RIVERDALE 9 RIVERDALE 9 RIVERDALE 9 RIVERDALE 9 RIVERDALE 9 RIVERDALE 9 WEST PULLMAN 9 RIVERDALE 9 WEST PULLMAN 9 RIVERDALE 9 WEST PULLMAN 9 RIVERDALE 9 WEST PULLMAN | Unverified Partially Verified Unverified Unverified Unverified Partially Verified Unverified | | |
| 25-22-319-008-0000 25-10-308-013-0000 25-34-130-013-0000 25-34-312-015-0000 25-34-312-015-0000 25-34-312-015-0000 25-34-312-015-0000 25-34-305-008-0000 25-32-310-0000 25-22-310-0000 25-22-30-067-0000 25-22-30-067-0000 25-34-408-005-0000 25-34-408-005-0000 25-34-408-010-0000 25-34-408-010-0000 25-34-408-010-0000 25-34-408-010-0000 25-34-408-010-0000 25-34-408-010-0000 25-34-408-010-0000 25-34-30-00000 25-34-30-00000 25-34-30-00000 25-34-30-00000 25-34-30-000000 25-34-30-00000000000000000000000000000000 | 13420 S CORLISS AVE 11821 S MICHIGAN AVE 21 E 10071H ST 13330 S DR MARTIN LUTHER KING JR DR 13765 S LEYDEN AVE 13320 S VERNON AVE 215 W 11971H ST 337 E 1347H PL 12059 S INDIANA AVE 28 E 1197H ST 15 E 1137H PL 1388 E KENSINGTON AVE 273 E KENSINGTON AVE 273 E KENSINGTON AVE 274 E 1347H PL 275 E 1347H PL 276 E 1347H PL 277 E 1347H PL 277 E 1347H PL 278 E 1347H ST 278 E 1347H ST 279 | Owned by City | | RS-3 RS-2 RS-2 RS-3 RS-2 RS-3 RS-3 B1-1 RS-2 RS-3 RS-3 RS-3 RS-3 RS-3 RS-1 RS-2 RS-2 RS-2 RS-2 RS-2 RS-2 RS-2 RS-2 | 9 ROSELAND 9 ROSELAND 9 ROSELAND 9 WEST PULLMAN 9 RIVERDALE 9 WEST PULLMAN 9 ROSELAND 9 RIVERDALE 9 RIVERDALE 9 RIVERDALE 9 RIVERDALE 9 RIVERDALE 9 WEST PULLMAN 9 ROSELAND 9 RIVERDALE 9 WEST PULLMAN 9 RIVERDALE 9 WEST PULLMAN 9 RIVERDALE | Unverified Partially Verified Unverified Unverified Unverified Partially Verified Unverified | | |
| 25-22-319-008-000 25-10-308-013-0000 25-34-312-013-0000 25-34-312-015-0000 25-34-312-015-0000 25-34-312-015-0000 25-34-305-008-0000 25-34-305-008-0000 25-22-300-0000 25-22-310-0000 25-22-310-0000 25-22-310-0000 25-22-310-0000 25-34-408-010-0000 25-34-408-010-0000 25-34-408-010-0000 25-34-408-010-0000 25-34-408-010-0000 25-34-408-010-0000 25-34-408-0000 25-34-408-0000 25-34-305-0000 25-34-408-00000 25-34-307-0000 25-34-307-0000 25-34-307-000000 25-34-308-00000 25-34-308-00000000000000000000000000000000 | 13420 S CORLISS AVE 11821 S MICHIGAN AVE 21 E 1007H ST 13330 S DR MARTIN LUTHER KING JR DR 13765 S LEYDEN AVE 13635 S INDIANA AVE 13320 S VERNON AVE 13320 S VERNON AVE 13320 S VERNON AVE 1337 E 134TH PL 12059 S INDIANA AVE 28 E 119TH ST 15 E 113TH PL 1388 E KENSINGTON AVE 10204 S EGGLESTON AVE 10204 S EGGLESTON AVE 132 E 134TH PL 13437 S CORLISS AVE 13375 S DR MARTIN LUTHER KING JR DR 35 E 118TH ST 11752 S INDIANA AVE 544 E 134TH PL 13337 S PRAIRIE AVE 13408 S MARYLAND AVE 13408 S MARYLAND AVE 19 W 119TH ST 13429 S EVANS AVE 13421 S EVANS AVE 13421 S EVANS AVE 13421 S EVANS AVE | Owned by City | | RS-3 RS-2 RS-2 RS-3 RS-2 RS-3 RS-1 RS-1 RS-1 RS-3 RS-3 RS-3 RS-3 RS-3 RS-3 RS-1 RS-2 RS-2 RS-2 RS-2 RS-2 RS-2 RS-2 RS-2 | 9 ROSELAND 9 ROSELAND 9 ROSELAND 9 WEST PULLMAN 9 RIVERDALE 9 WEST PULLMAN 9 RIVERDALE 9 WEST PULLMAN 9 RIVERDALE 9 WEST PULLMAN 9 RIVERDALE | Unverified Partially Verified Unverified Unverified Unverified Partially Verified Unverified | | |
| 25-22-319-008-0000 25-30-308-013-0000 25-34-312-015-0000 25-34-312-066-0000 25-34-312-015-0000 25-34-312-015-0000 25-34-305-008-0000 25-27-117-009-0000 25-22-300-019-0000 25-22-300-0000 25-22-300-0000 25-22-300-0000 25-22-300-0000 25-34-408-005-0000 25-34-408-005-0000 25-34-408-005-0000 25-34-408-005-0000 25-34-408-005-0000 25-34-406-010-0000 25-34-314-02-0000 25-34-314-02-0000 25-34-314-02-0000 25-34-310-0000 25-34-406-015-0000 25-34-406-015-0000 25-34-406-015-0000 25-34-406-015-0000 25-34-406-015-0000 25-34-406-015-0000 25-34-310-0000 25-34-310-0000 25-34-406-015-0000 25-38-30-010-0000 25-38-30-010-0000 25-38-408-005-0000 25-38-408-005-0000 25-38-408-005-0000 | 13420 \$ CORLISS AVE 11821 \$ MICHIGAN AVE 21 £ 10071H ST 13330 \$ DR MARTIN LUTHER KING JR DR 13765 \$ LEYDEN AVE 133635 \$ INDIANA AVE 13320 \$ VERNON AVE 215 W 1197H \$T 12059 \$ INDIANA AVE 28 £ 1197H \$T 15 £ 1137H PL 12059 \$ INDIANA AVE 28 £ 1197H \$T 28 £ KENSINGTON AVE 373 £ KENSINGTON AVE 10204 \$ EGGLESTON AVE 10204 \$ EGGLESTON AVE 1326 \$ DR MARTIN LUTHER KING JR DR 13437 \$ CORLISS AVE 13326 \$ DR MARTIN LUTHER KING JR DR 13437 \$ SORUS AVE 13326 \$ DR MARTIN LUTHER KING JR DR 13437 \$ SORUS AVE 13340 \$ DR MARTIAN AVE 544 £ 1347H PL 13337 \$ PRAIRIE AVE 13408 \$ MARYLAND AVE 209 W 1197H \$T 13409 \$ EVANS AVE 13431 \$ MARYLAND AVE 604 £ 1347H PL | Owned by City | | RS-3 RS-2 RS-2 RS-3 RS-2 RS-3 RS-3 B3-1 RS-3 RS-3 RS-3 RS-3 RS-3 RS-2 RS-2 RS-2 RS-2 RS-2 RS-2 RS-2 RS-2 | 9 ROSELAND 9 ROSELAND 9 ROSELAND 9 WEST PULLMAN 9 RIVERDALE 9 WEST PULLMAN 9 ROSELAND 9 RIVERDALE 9 RIVERDALE 9 RIVERDALE 9 RIVERDALE 9 RIVERDALE 9 RIVERDALE 9 WEST PULLMAN 9 RIVERDALE 9 RIVERDALE 9 RIVERDALE 9 RIVERDALE 9 RIVERDALE 9 RIVERDALE 9 WEST PULLMAN 9 RIVERDALE | Unverified Partially Verified Unverified Unverified Unverified Partially Verified Unverified | | |
| 25-22-319-008-0000 25-10-308-013-0000 25-34-103-013-0000 25-34-312-015-0000 25-34-312-015-0000 25-34-312-015-0000 25-34-312-015-0000 25-32-305-0000 25-32-305-0000 25-22-300-0000 25-22-30-019-0000 25-22-30-067-0000 25-22-30-067-0000 25-32-30-067-0000 25-34-403-050-0000 25-34-408-010-0000 25-34-408-010-0000 25-34-408-010-0000 25-34-408-010-0000 25-34-408-010-0000 25-34-408-010-0000 25-34-408-010-0000 25-34-30-00000 25-34-30-00000 25-34-30-000000 25-34-30-00000 25-34-30-00000 25-34-30-00000 25-34-30-00000 25-34-30-00000 25-34-30-000000 25-34-30-000000 25-34-30-00000000000000000000000000000000 | 13420 S CORLISS AVE 11821 S MICHIGAN AVE 21 E 10071H ST 13330 S DR MARTIN LUTHER KING JR DR 13765 S LEYDEN AVE 13320 S VERNON AVE 215 W 11971H ST 337 E 13471H PL 12059 S INDIANA AVE 28 E 11971H ST 15 E 11371H PL 1388 E KENSINGTON AVE 273 E KENSINGTON AVE 273 E KENSINGTON AVE 273 E 13471H PL 273 E 13471H PL 274 S CORLISS AVE 275 E 13471H PL 275 E 13471H PL 277 E 13471H ST 277 E 13471H ST 277 E 13471H ST 278 E 13 | Owned by City | | RS-3 RS-2 RS-2 RS-3 RS-2 RS-3 RS-2 RS-3 RS-3 B1-1 RS-2 RS-3 RS-3 RS-3 RS-3 RS-3 RS-1 RS-2 RS-2 RS-2 RS-2 RS-2 RS-2 RS-2 RS-2 | 9 ROSELAND 9 ROSELAND 9 ROSELAND 9 WEST PULLMAN 9 RIVERDALE 9 WEST PULLMAN 9 RIVERDALE 9 WEST PULLMAN 9 ROSELAND 9 WEST PULLMAN 9 RIVERDALE 9 WEST PULLMAN 9 RIVERDALE 9 RIVERDALE 9 WEST PULLMAN 9 RIVERDALE 9 RIVERDALE 9 WEST PULLMAN 9 RIVERDALE 9 WEST PULLMAN 9 RIVERDALE | Unverified Verified | | |
| 25-22-319-008-0000 25-31-308-013-0000 25-34-312-066-0000 25-34-312-066-0000 25-34-312-065-0000 25-34-312-065-0000 25-32-308-008-0000 25-27-117-009-0000 25-22-309-009-0000 25-22-309-009-0000 25-22-309-009-0000 25-22-309-009-0000 25-32-34-009-0000 25-34-408-006-0000 25-34-408-006-0000 25-34-408-006-0000 25-34-408-006-0000 25-34-314-012-0000 25-34-314-026-0000 25-34-314-026-0000 25-34-408-006-0000 25-34-408-006-0000 25-34-408-006-0000 25-34-408-006-0000 25-34-408-006-0000 25-34-408-008-0000 25-34-408-008-0000 25-34-408-008-0000 25-34-408-008-0000 25-34-408-008-0000 25-34-408-008-0000 25-34-408-008-0000 25-34-408-008-0000 25-34-408-008-0000 25-34-408-008-0000 25-34-408-008-0000 25-34-408-058-0000 25-34-408-058-0000 25-34-408-058-0000 25-34-408-058-0000 25-34-408-058-0000 25-34-408-058-0000 25-34-408-058-0000 25-34-408-058-0000 25-34-408-058-0000 | 13420 \$ CORLISS AVE 11821 \$ MICHIGAN AVE 21 £ 1007H \$ 1 13330 \$ DR MARTIN LUTHER KING JR DR 13765 \$ LEYDEN AVE 13635 \$ INDIANA AVE 13320 \$ VERNON AVE 215 W 119TH \$ T 137 £ 134TH PL 12059 \$ INDIANA AVE 28 £ 119TH \$ T 15 £ 113TH PL 188 £ KENSINGTON AVE 10204 \$ EGGLESTON AVE 10204 \$ EGGLESTON AVE 1321 £ ATH PL 1341 PL 1341 PL 135 £ LISTH ST 1347 \$ CORLISS AVE 13375 \$ DR MARTIN LUTHER KING JR DR 135 £ 118TH \$ T 11752 \$ INDIANA AVE 244 £ 134TH PL 13337 \$ PRAIRIE AVE 13408 \$ MARYLAND AVE 299 W 119TH \$ T 14340 \$ MARYLAND AVE 13431 \$ MARYLAND AVE 13431 \$ MARYLAND AVE 13431 \$ MARYLAND AVE 13431 \$ MARYLAND AVE 10111 \$ MICHIGAN AVE 13415 \$ MARYLAND AVE 13415 \$ MARYLAND AVE 13415 \$ MARYLAND AVE 13415 \$ MICHIGAN AVE 13415 \$ MARYLAND AVE | Owned by City | | RS-3 RS-2 RS-3 RS-2 RS-3 RS-2 RS-3 RS-1 RS-3 RS-1 RS-3 RS-3 RS-3 RS-3 RS-3 RS-2 RS-2 RS-2 RS-2 RS-2 RS-2 RS-2 RS-2 | 9 ROSELAND 9 ROSELAND 9 ROSELAND 9 WEST PULLMAN 9 RIVERDALE 9 WEST PULLMAN 9 RIVERDALE 9 WEST PULLMAN 9 RIVERDALE 9 WEST PULLMAN 9 RIVERDALE 9 RIVERDALE 9 WEST PULLMAN 9 RIVERDALE 9 RIVERDALE 9 RIVERDALE 9 RIVERDALE 9 RIVERDALE 9 RIVERDALE | Unverified Partially Verified Unverified Unverified Unverified Unverified Partially Verified Unverified | | |
| 25-22-319-008-0000 25-10-308-013-0000 25-34-103-013-0000 25-34-312-015-0000 25-34-312-015-0000 25-34-312-015-0000 25-34-312-015-0000 25-32-305-0000 25-32-305-0000 25-22-300-0000 25-22-30-019-0000 25-22-30-067-0000 25-22-30-067-0000 25-32-30-067-0000 25-34-403-050-0000 25-34-408-010-0000 25-34-408-010-0000 25-34-408-010-0000 25-34-408-010-0000 25-34-408-010-0000 25-34-408-010-0000 25-34-408-010-0000 25-34-30-00000 25-34-30-00000 25-34-30-000000 25-34-30-00000 25-34-30-00000 25-34-30-00000 25-34-30-00000 25-34-30-00000 25-34-30-000000 25-34-30-000000 25-34-30-00000000000000000000000000000000 | 13420 S CORLISS AVE 11821 S MICHIGAN AVE 21 E 10071H ST 13330 S DR MARTIN LUTHER KING JR DR 13765 S LEYDEN AVE 13320 S VERNON AVE 215 W 11971H ST 337 E 13471H PL 12059 S INDIANA AVE 28 E 11971H ST 15 E 11371H PL 1388 E KENSINGTON AVE 273 E KENSINGTON AVE 273 E KENSINGTON AVE 273 E 13471H PL 273 E 13471H PL 274 S CORLISS AVE 275 E 13471H PL 275 E 13471H PL 277 E 13471H ST 277 E 13471H ST 277 E 13471H ST 278 E 13 | Owned by City | | RS-3 RS-2 RS-2 RS-3 RS-2 RS-3 RS-2 RS-3 RS-3 B1-1 RS-2 RS-3 RS-3 RS-3 RS-3 RS-3 RS-1 RS-2 RS-2 RS-2 RS-2 RS-2 RS-2 RS-2 RS-2 | 9 ROSELAND 9 ROSELAND 9 ROSELAND 9 WEST PULLMAN 9 RIVERDALE 9 WEST PULLMAN 9 RIVERDALE 9 WEST PULLMAN 9 ROSELAND 9 WEST PULLMAN 9 RIVERDALE 9 WEST PULLMAN 9 RIVERDALE 9 RIVERDALE 9 WEST PULLMAN 9 RIVERDALE 9 RIVERDALE 9 WEST PULLMAN 9 RIVERDALE 9 WEST PULLMAN 9 RIVERDALE | Unverified Verified | | |

| 25-34-302-007-0000 | 427 E 134TH ST | Owned by City | - | M1-1 | 9 RIVERDALE | Unverified | - |
|-------------------------------------------------------------------------------------------------------------------------------------------------------------------------------------------------------------------------------------------------------------------------------------------------------------------------------------------------------------------------------------------------------------------------------------------------------------------------------------------------------------------------------------------------------------------------------------------------------------------------------------------------------------------------------------------------------------------------------------------------------------------------------------------------------------------------------------------------------------------------------------------------------------------------------------------------------------------------------------------------------------------------------------------------------------------------------------------------------------------------------------------------------------------------------------------------------------------------------------------------------------------------------------------------------------------------------------------------------------------------------------------------------------------------------------------------------------------------------------------------------------------------------------------------------------------------------------------------------------------------------------------------------------------|--------------------------------------------------------------------------------------------------------------------------------------------------------------------------------------------------------------------------------------------------------------------------------------------------------------------------------------------------------------------------------------------------------------------------------------------------------------------------------------------------------------------------------------------------------------------------------------------------------------------------------------------------------------------------------------------------------------------------------------------------------------------------------------------------------------------------------------------------------------------------------------------------------------------------------------------------------------------------------------------------------------------------------------------------------------------------------------------------------------------------------------------------------------------------------------------------------------------------------------------------------------------------------------------------------------------------------------------------------------------------------------------------------------------------------------------------------------------------------------------------------------------------------------------------------------------------------|--------------------------------------------------------------------------------------------------------------------------------------------------------------------------------------------------------------------------------------------------------------------------------------------------------------------------------------------------------------------------------------------------------------------------------------------------------------------------------------------------------------------------------------------------------------------------------------------------------------------------------------------------------------------------------------------------------------------------------------------------------------------------------------------------------------------------------------------------------------------------------------------------------------------------------------------------------------------------------------------------------------------------------------------------------------------------------------------------------------------------------------------------------------------------------------------------------------------------------------------------------------------------------------------------------------------------------------------------------------------------------------------------------------------------------------------------------------------------------------------------------------------------------------------------------------------------------------------------------------------------------------------------------------------------------------------------------------------------------------------------------------------------------------------------------------------------------------------------------------------------------------------------------------------------------------------------------------------------------------------------------------------------------------------------------------------------------------------------------------------------------|-----------------------|------------------------------------------------------------------------------------------------------------------------------------------------------------------------------------------------------------------------------------------------------------------------------------------------------------------------------------------------------------------------------------------------------------------------------------------------------------------------------------------------------------------------------------------------------------------------------------------------------------------------------------------------------------------------------------------------------------------------------------------------------------------------------------------------------------------------------------------------------------------------------------------------------------------------------------------------------------------------------------------------------------------------------------------------------------------------------------------------------------------------------------------------------------------------------------------------------------------------------------------------------------------------------------------------------------------------------------------------------------------------------------------------------------|------------------------------------------------------------------------------------------------------------------------------------------------------------------------------------------------------------------------------------------------------------------------------------------------------------------------------------------------------------------------------------------------------------------------------------------------------------------------------------------------------------------------------------------------------------------------------------------------------------------------------------------------------------------------------------------------------------------------------------------------------------------------------------------------------------------------------------------------------------------------------------------------------------------------------------------------------------------------------------------------------------------------------------------------------------------------------------------------------------------------------------------------------------------------------------------------------------------------------------------------------------------------------------------------------------------------------------------------------------------------------------------------|----------------------------------------------------------------------------------------------------------------------------------------------------------------------------------------------------------------------------------------------------------------------------------------------------------------------------------------------------------------------------------------------------------------------------------------------------------------------------------------------------------------------------------------------------------------------------------------------------------------------------------------------------------------------------------------------------------------------------------------------------------------------------------------------------------------------------------------------------------------------------------------------------------------------------|--------------------------|
| 25-15-309-020-0000 25-34-408-014-0000 | 10810 S MICHIGAN AVE 955 E 134TH ST | Owned by City Owned by City | - | B3-2 RS-2 | 9 ROSELAND 9 RIVERDALE | Partially Verified Unverified | - |
| 25-15-203-012-0000 | 563 E 103RD ST | Owned by City | - | B3-1 | 9 ROSELAND | Unverified | |
| 25-34-103-031-0000 | 13306 S DR MARTIN LUTHER KING JR DR | Owned by City | _ | RS-2 | 9 RIVERDALE | Partially Verified | - |
| 25-22-119-004-0000 | 11443 S MICHIGAN AVE | Owned by City | - | B3-2 | 9 ROSELAND | Unverified | _ |
| 25-34-300-028-0000 | 243 E 134TH ST | Owned by City | - | RS-2 | 9 RIVERDALE | Unverified | |
| 25-15-318-010-0000 | 10923 S MICHIGAN AVE | Owned by City | - | B3-2 | 9 ROSELAND | Unverified | - |
| 25-22-317-012-0000 | 11731 S CALUMET AVE | Owned by City | - | RS-3 | 9 WEST PULLMAN | Unverified | |
| 25-34-302-017-0000 | 411 E 134TH ST | Owned by City | - | M1-1 | 9 RIVERDALE | Unverified | - |
| 25-34-403-009-0000 | 637 E 134TH ST | Owned by City | - | RS-2 | 9 RIVERDALE | Unverified | - |
| 25-22-321-020-0000 | 143 E 118TH PL | Owned by City | - | RS-3 | 9 WEST PULLMAN | Unverified | |
| 25-27-112-014-0000 | 12010 S CALUMET AVE | Owned by City | - | RS-3 | 9 WEST PULLMAN | Unverified | |
| 25-34-407-001-0000 | 13401 S MARYLAND AVE | Owned by City | - | RS-2 | 9 RIVERDALE | Unverified | |
| 25-34-308-012-0000 | 237 E 135TH PL | Owned by City | - | RS-2 | 9 RIVERDALE | Unverified | |
| 25-34-403-038-0000 | 648 E 134TH PL | Owned by City | - | RS-2 | 9 RIVERDALE | Unverified | - |
| 25-15-310-012-0000 | 10837 S MICHIGAN AVE | Owned by City | - | B3-2 | 9 ROSELAND | Unverified | - |
| 25-34-403-057-0000 | 608 E 134TH PL | Owned by City | - | RS-2 | 9 RIVERDALE | Unverified | - |
| 25-34-314-024-0000 | 540 E 134TH PL | Owned by City | - | M1-1 | 9 RIVERDALE | Unverified | - |
| 25-34-404-004-0000 | 13413 S EVANS AVE | Owned by City | - | RS-2 | 9 RIVERDALE | Unverified | - |
| 25-22-313-007-0000 25-34-406-019-0000 | 11757 S STATE ST 13424 S MARYLAND AVE | Owned by City | - | RM-5 RS-2 | 9 WEST PULLMAN 9 RIVERDALE | Unverified Unverified | - |
| 25-28-203-001-0000 | 225 W 119TH ST | Owned by City Owned by City | | B1-1 | 9 WEST PULLMAN | Unverified | |
| 25-03-422-016-0000 | 9347 S LYON AVE | Owned by City | _ | RS-3 | 9 CHATHAM | Unverified | |
| 25-15-301-034-0000 | 38 E 108TH ST | Owned by City | _ | RS-3 | 9 ROSELAND | Unverified | _ |
| 25-27-112-015-0000 | 12014 S CALUMET AVE | Owned by City | _ | RS-3 | 9 WEST PULLMAN | Unverified | _ |
| 25-34-406-016-0000 | 13412 S MARYLAND AVE | Owned by City | - | RS-2 | 9 RIVERDALE | Unverified | - |
| 25-34-407-009-0000 | 13429 S MARYLAND AVE | Owned by City | - | RS-2 | 9 RIVERDALE | Unverified | - |
| 25-15-318-044-0000 | 10937 S MICHIGAN AVE | Owned by City | - | B3-2 | 9 ROSELAND | Unverified | |
| 25-34-305-006-0000 | 327 E 134TH PL | Owned by City | - | RS-2 | 9 RIVERDALE | Unverified | |
| 25-15-321-018-0000 | 11036 S WABASH AVE | Owned by City | - | B3-2 | 9 ROSELAND | Unverified | - |
| 25-34-314-027-0000 | 549 E 134TH ST | Owned by City | - | M1-1 | 9 RIVERDALE | Unverified | - |
| 25-34-404-013-0000 | 13412 S CORLISS AVE | Owned by City | - | RS-2 | 9 RIVERDALE | Unverified | - |
| 25-27-107-015-0000 | 355 E 119TH PL | Owned by City | - | RS-3 | 9 WEST PULLMAN | Unverified | |
| 25-34-403-037-0000 | 644 E 134TH PL | Owned by City | - | RS-2 | 9 RIVERDALE | Unverified | |
| 25-28-204-023-0000 | 11914 S LA SALLE ST | Owned by City | - | RS-3 | 9 WEST PULLMAN | Unverified | - |
| 25-09-427-039-0000 | 142 W 103RD ST | Owned by City | - | B3-1 | 9 ROSELAND | Unverified | - |
| 25-28-223-009-0000 | 12131 S LAFAYETTE AVE | Owned by City | - | RS-2 | 9 WEST PULLMAN | Partially Verified | - |
| 25-15-320-013-0000 | 38 E 110TH PL | Owned by City | - | B3-2 | 9 ROSELAND | Unverified | - |
| 25-27-109-024-0000 | 12000 S MICHIGAN AVE | Owned by City | - | B3-1 | 9 WEST PULLMAN 9 ROSELAND | Unverified | - |
| 25-15-203-033-0000 25-34-406-011-0000 | 631 E 103RD ST 13441 S CORLISS AVE | Owned by City Owned by City | - | B3-1 RS-2 | 9 RIVERDALE | Unverified Unverified | - |
| 25-34-408-002-0000 | 907 E 134TH ST | Owned by City | - | RS-2 | 9 RIVERDALE | Partially Verified | |
| 25-34-101-006-0000 | 13327 S INDIANA AVE | Owned by City | | RS-2 | 9 RIVERDALE | Unverified | |
| 26-05-108-041-0000 | 3252 E 91ST ST | Owned by City | _ | RS-2 | 10 SOUTH CHICAGO | Unverified | _ |
| 26-06-209-021-0000 | 8849 S EXCHANGE AVE | Owned by City | Υ | RT-4 | 10 SOUTH CHICAGO | Partially Verified | _ |
| 25-12-442-041-0000 | 10452 S HOXIE AVE | Owned by City | Y | RS-3 | 10 SOUTH DEERING | Partially Verified | _ |
| 26-07-161-013-0000 | 10029 S COMMERCIAL AVE | Owned by City | - | RS-2 | 10 SOUTH DEERING | Verified | 7/9/2002 - |
| 26-06-419-027-0000 | 9372 S BRANDON AVE | Owned by City | - | RS-2 | 10 SOUTH CHICAGO | Partially Verified | |
| | | | | | | | |
| 26-05-105-044-0000 | 3320 E 90TH ST | Owned by City | - | RS-2 | 10 SOUTH CHICAGO | Verified | 6/3/2002 - |
| 26-05-105-044-0000 26-07-161-016-0000 | 3320 E 90TH ST 10037 S COMMERCIAL AVE | | - | RS-2 RS-2 | | | 6/3/2002 - 7/9/2002 - |
| | | Owned by City Owned by City Owned by City | - - | | 10 SOUTH CHICAGO | Verified | |
| 26-07-161-016-0000 | 10037 S COMMERCIAL AVE | Owned by City Owned by City | - - - | RS-2 RS-2 B3-2 | 10 SOUTH CHICAGO 10 SOUTH DEERING | Verified Verified | 7/9/2002 - |
| 26-07-161-016-0000 26-05-113-011-0000 21-31-422-035-0000 21-31-422-038-0000 | 10037 S COMMERCIAL AVE 3329 E 91ST ST 2810 E 87TH ST 2818 E 87TH ST | Owned by City Owned by City Owned by City Owned by City Owned by City | - - - | RS-2 RS-2 B3-2 B3-2 | 10 SOUTH CHICAGO 10 SOUTH DEERING 10 SOUTH CHICAGO 10 SOUTH CHICAGO 10 SOUTH CHICAGO | Verified Verified Partially Verified Unverified Unverified | 7/9/2002 - |
| 26-07-161-016-0000 26-05-113-011-0000 21-31-422-035-0000 21-31-422-038-0000 26-06-225-012-0000 | 10037 S COMMERCIAL AVE 3329 E 915T ST 2810 E 87TH ST 2818 E 87TH ST 9004 S BALTIMORE AVE | Owned by City Owned by City Owned by City Owned by City Owned by City Owned by City | - | RS-2 RS-2 B3-2 B3-2 RT-4 | 10 SOUTH CHICAGO 10 SOUTH DEERING 10 SOUTH CHICAGO 10 SOUTH CHICAGO 10 SOUTH CHICAGO 10 SOUTH CHICAGO | Verified Verified Partially Verified Unverified Unverified Unverified | 7/9/2002 - |
| 26-07-161-016-0000 26-05-113-011-0000 21-31-422-035-0000 21-31-422-038-0000 26-06-225-012-0000 26-06-225-017-0000 | 10037 S COMMERCIAL AVE 3329 E 91ST ST 2810 E 87TH ST 2818 E 87TH ST 9004 S BALTIMORE AVE 9114 S BALTIMORE AVE | Owned by City | - - - - - | RS-2 RS-2 B3-2 B3-2 RT-4 B1-5 | 10 SOUTH CHICAGO 10 SOUTH DEERING 10 SOUTH CHICAGO | Verified Verified Partially Verified Unverified Unverified Unverified Unverified Unverified | 7/9/2002 - |
| 26-07-161-016-0000 26-05-113-011-0000 21-31-422-035-0000 21-31-422-038-0000 26-06-225-012-0000 26-06-225-017-0000 26-06-225-017-0000 | 10037 S COMMERCIAL AVE 3329 E 91ST ST 2810 E 87TH ST 2818 E 87TH ST 9004 S BALTIMORE AVE 9114 S BALTIMORE AVE 9036 S BALTIMORE AVE | Owned by City | - | RS-2 RS-2 B3-2 B3-2 RT-4 B1-5 RT-4 | 10 SOUTH CHICAGO 10 SOUTH DEERING 10 SOUTH CHICAGO | Verified Verified Partially Verified Unverified Unverified Unverified Unverified Unverified | 7/9/2002 - |
| 26-07-161-016-0000 26-05-113-011-0000 21-31-422-035-0000 21-31-422-038-0000 26-06-225-012-0000 26-06-225-017-0000 26-06-225-024-0000 26-05-102-034-0000 | 10037 S COMMERCIAL AVE 3329 E 91ST ST 2810 E 87TH ST 2818 E 87TH ST 9004 S BALTIMORE AVE 9114 S BALTIMORE AVE 9036 S BALTIMORE AVE 8828 S BUFFALO AVE | Owned by City Owned by City | - | RS-2 RS-2 B3-2 B3-2 RT-4 B1-5 RT-4 RT-3.5 | 10 SOUTH CHICAGO 10 SOUTH DEERING 10 SOUTH CHICAGO | Verified Verified Partially Verified Unverified Unverified Unverified Unverified Unverified Unverified | 7/9/2002 - |
| 26-07-161-016-0000 26-05-113-011-0000 21-31-422-038-0000 21-31-422-038-0000 26-06-225-017-0000 26-06-225-017-0000 26-06-225-024-0000 26-05-102-034-0000 26-05-108-025-0000 | 10037 S COMMERCIAL AVE 3329 E 91ST ST 2810 E 97TH ST 2818 E 87TH ST 9004 S BALTIMORE AVE 9114 S BALTIMORE AVE 9036 S BALTIMORE AVE 9036 S BALTIMORE AVE 9016 S BUFFALO AVE | Owned by City Owned by City | - - - - | RS-2 RS-2 B3-2 B3-2 RT-4 B1-5 RT-4 RT-3.5 RS-3 | 10 SOUTH CHICAGO 10 SOUTH DEERING 10 SOUTH CHICAGO | Verified Verified Partially Verified Unverified Unverified Unverified Unverified Unverified Unverified Unverified Unverified | 7/9/2002 - |
| 26-07-161-016-0000 26-05-113-011-0000 21-31-422-035-0000 21-31-422-038-0000 26-06-225-017-0000 26-06-225-017-0000 26-05-102-034-0000 26-05-102-034-0000 26-05-102-034-0000 26-05-109-028-0000 | 10037 S COMMERCIAL AVE 3329 E 91ST ST 2810 E 87TH ST 2818 E 87TH ST 9004 S BALTIMORE AVE 9114 S BALTIMORE AVE 9036 S BALTIMORE AVE 8828 S BUFFALO AVE 9016 S BUFFALO AVE 3300 E 91ST ST | Owned by City Owned by City | - | RS-2 RS-2 B3-2 B3-2 RT-4 B1-5 RT-4 RT-3.5 RS-3 RS-2 | 10 SOUTH CHICAGO 10 SOUTH DEERING 10 SOUTH CHICAGO | Verified Verified Partially Verified Unverified | 7/9/2002 - |
| 26-07-161-016-0000 26-05-113-011-00000 21-31-422-038-0000 21-31-422-038-0000 26-06-225-012-0000 26-06-225-012-0000 26-05-102-034-0000 26-05-102-034-0000 26-05-108-025-0000 26-05-108-025-00000 26-05-109-032-0000 | 10037 S COMMERCIAL AVE 3329 E 91ST ST 2810 E 87TH ST 2818 E 87TH ST 9004 S BALTIMORE AVE 9114 S BALTIMORE AVE 9036 S BALTIMORE AVE 8828 S BUFFALO AVE 9016 S BUFFALO AVE 3016 E 91ST ST 3310 E 91ST ST | Owned by City Owned by City | - - - - | RS-2 RS-2 B3-2 B3-2 RT-4 B1-5 RT-4 RT-3.5 RS-3 RS-2 RS-2 | 10 SOUTH CHICAGO 10 SOUTH DEERING 10 SOUTH CHICAGO | Verified Verified Partially Verified Unverified | 7/9/2002 - |
| 26-07-161-016-0000 26-05-113-011-0000 21-31-422-038-0000 21-31-422-038-0000 26-06-225-017-0000 26-06-225-017-0000 26-06-225-024-0000 26-05-102-034-0000 26-05-109-032-0000 26-05-109-032-0000 26-05-109-032-0000 26-05-109-032-0000 | 10037 S COMMERCIAL AVE 3329 E 91ST ST 2818 E 87TH ST 2818 E 87TH ST 9004 S BALTIMORE AVE 9114 S BALTIMORE AVE 9036 S BALTIMORE AVE 8828 S BUFFALO AVE 9006 S BUFFALO AVE 3300 E 91ST ST 3310 E 91ST ST 3240 E 89TH ST | Owned by City Owned by City | - - - - | RS-2 RS-2 B3-2 B3-2 RT-4 B1-5 RT-4 RT-3.5 RS-3 RS-2 RS-2 RT-4 | 10 SOUTH CHICAGO 10 SOUTH CHERING 10 SOUTH CHICAGO | Verified Verified Partially Verified Unverified | 7/9/2002 - |
| 26-07-161-016-0000 26-05-113-011-0000 21-31-422-038-0000 21-31-422-038-0000 26-06-225-017-0000 26-06-225-017-0000 26-05-102-034-0000 26-05-102-034-0000 26-05-109-032-0000 26-05-109-032-0000 26-05-109-032-0000 26-05-103-014-0000 | 10037 S COMMERCIAL AVE 3329 E 91ST ST 2810 E 87TH ST 2818 E 87TH ST 9004 S BALTIMORE AVE 9114 S BALTIMORE AVE 9036 S BALTIMORE AVE 8828 S BUFFALO AVE 9016 S BUFFALO AVE 3300 E 91ST ST 3310 E 91ST ST 3240 E 897H ST 8835 S BUFFALO AVE | Owned by City | - - - - | RS-2 RS-2 B3-2 B3-2 RT-4 B1-5 RT-4 RT-3.5 RS-3 RS-2 RS-2 RT-4 RT-3.5 | 10 SOUTH CHICAGO | Verified Verified Partially Verified Unverified | 7/9/2002 - |
| 26-07-161-016-0000 26-05-113-011-0000 21-31-422-038-0000 21-31-422-038-0000 26-06-225-017-0000 26-06-225-017-0000 26-06-225-024-0000 26-05-102-034-0000 26-05-109-032-0000 26-05-109-032-0000 26-05-109-032-0000 26-05-109-032-0000 | 10037 S COMMERCIAL AVE 3329 E 91ST ST 2818 E 87TH ST 2818 E 87TH ST 9004 S BALTIMORE AVE 9114 S BALTIMORE AVE 9036 S BALTIMORE AVE 8828 S BUFFALO AVE 9006 S BUFFALO AVE 3300 E 91ST ST 3310 E 91ST ST 3240 E 89TH ST | Owned by City Owned by City | - - - - | RS-2 RS-2 B3-2 B3-2 RT-4 B1-5 RT-4 RT-3.5 RS-3 RS-2 RS-2 RT-4 | 10 SOUTH CHICAGO 10 SOUTH CHERING 10 SOUTH CHICAGO | Verified Verified Partially Verified Unverified | 7/9/2002 - |
| 26-07-161-016-0000 26-05-113-011-0000 21-31-422-038-0000 21-31-422-038-0000 26-06-225-012-0000 26-06-225-012-0000 26-05-102-034-0000 26-05-102-034-0000 26-05-109-028-0000 26-05-109-028-0000 26-05-109-028-0000 26-05-109-032-0000 26-05-109-031-00000 26-05-103-014-00000 26-05-103-015-00000 | 10037 S COMMERCIAL AVE 3329 E 91ST ST 2810 E 87TH ST 2818 E 87TH ST 9004 S BALTIMORE AVE 9114 S BALTIMORE AVE 9036 S BALTIMORE AVE 8828 S BUFFALO AVE 9016 S BUFFALO AVE 300E 91ST ST 3310 E 91ST ST 3240 E 89TH ST 8835 S BUFFALO AVE | Owned by City | - - - - | RS-2 RS-2 B3-2 B3-2 RT-4 B1-5 RT-4 RT-3.5 RS-3 RS-2 RS-2 RT-4 RT-3.5 RT-3.5 | 10 SOUTH CHICAGO 10 SOUTH DEERING 10 SOUTH CHICAGO | Verified Verified Partially Verified Unverified | 7/9/2002 - |
| 26-07-161-016-0000 26-05-113-011-0000 21-31-422-038-0000 21-31-422-038-0000 26-06-225-012-0000 26-06-225-017-0000 26-06-225-024-0000 26-05-108-025-0000 26-05-108-025-0000 26-05-109-032-0000 26-05-109-032-0000 26-05-103-015-0000 26-05-103-015-0000 | 10037 S COMMERCIAL AVE 3329 E 91ST ST 2818 E 87TH ST 2818 E 87TH ST 9004 S BALTIMORE AVE 9114 S BALTIMORE AVE 9036 S BALTIMORE AVE 8828 S BUFFALO AVE 9300 E 91ST ST 3310 E 91ST ST 3240 E 89TH ST 8835 S BUFFALO AVE 8837 S BUFFALO AVE | Owned by City | - - - - | RS-2 RS-2 B3-2 B3-2 RT-4 B1-5 RT-4 RT-3.5 RS-3 RS-2 RS-2 RT-4 RT-3.5 RT-3.5 RT-3.5 | 10 SOUTH CHICAGO | Verified Verified Partially Verified Unverified | 7/9/2002 - |
| 26-07-161-016-0000 26-05-113-011-0000 21-31-422-038-0000 21-31-422-038-0000 26-06-225-017-0000 26-06-225-017-0000 26-05-102-034-0000 26-05-102-034-0000 26-05-109-032-0000 26-05-109-032-0000 26-05-103-018-0000 26-05-103-018-0000 26-05-103-018-0000 26-05-103-018-0000 26-05-103-018-0000 | 10037 S COMMERCIAL AVE 3329 E 91ST ST 2818 E 87TH ST 2818 E 87TH ST 9004 S BALTIMORE AVE 9114 S BALTIMORE AVE 9036 S BALTIMORE AVE 8828 S BUFFALO AVE 8828 S BUFFALO AVE 3300 E 91ST ST 3310 E 91ST ST 3310 E 91ST ST 8835 S BUFFALO AVE 8837 S BUFFALO AVE 8837 S BUFFALO AVE 8837 S BUFFALO AVE | Owned by City | - - - - | RS-2 RS-2 RS-2 RS-2 RT-4 B1-5 RT-4 RT-3.5 RS-3 RS-2 RS-2 RT-4 RT-3.5 RT-3.5 RT-3.5 | 10 SOUTH CHICAGO | Verified Verified Partially Verified Unverified | 7/9/2002 - |
| 26-07-161-016-0000 26-05-113-011-0000 21-31-422-038-0000 21-31-422-038-0000 26-06-225-017-0000 26-06-225-017-0000 26-05-102-034-0000 26-05-108-025-0000 26-05-109-032-0000 26-05-109-032-0000 26-05-103-014-0000 26-05-103-014-0000 26-05-103-018-0000 26-05-103-018-0000 26-05-103-018-0000 26-05-103-018-0000 26-05-103-018-0000 26-05-103-0323-0000 26-05-103-0323-0000 | 10037 S COMMERCIAL AVE 3329 E 91ST ST 2810 E 87TH ST 2818 E 87TH ST 2818 E 87TH ST 9004 S BALTIMORE AVE 9114 S BALTIMORE AVE 9036 S BALTIMORE AVE 8828 S BUFFALO AVE 9036 S BUFFALO AVE 3300 E 91ST ST 3310 E 91ST ST 3310 E 91ST ST 3840 E 89TH ST 8835 S BUFFALO AVE 8837 S BUFFALO AVE 8839 S BUFFALO AVE | Owned by City | | RS-2 RS-2 RS-2 RT-4 B1-5 RT-4 B1-5 RS-3 RS-2 RS-2 RS-2 RT-4 RT-3.5 RT-3.5 RT-3.5 RT-3.5 RT-3.5 | 10 SOUTH CHICAGO 10 SOUTH DEERING 10 SOUTH CHICAGO | Verified Verified Partially Verified Unverified | 7/9/2002 - |
| 26-07-161-016-0000 26-05-113-011-0000 21-31-422-038-0000 21-31-422-038-0000 26-06-225-012-0000 26-06-225-017-0000 26-06-225-012-0000 26-05-102-034-0000 26-05-109-028-0000 26-05-109-032-0000 26-05-103-018-0000 26-05-103-018-0000 26-05-103-018-0000 26-05-103-018-0000 26-06-219-008-0000 26-06-219-008-0000 26-06-219-008-0000 26-06-219-008-0000 26-06-219-008-0000 26-06-219-008-0000 26-06-219-008-0000 26-06-219-016-00000 26-06-219-016-00000 | 10037 S COMMERCIAL AVE 3329 E 91ST ST 2818 E 87TH ST 2818 E 87TH ST 9004 S BALTIMORE AVE 9014 S BALTIMORE AVE 9036 S BALTIMORE AVE 9036 S BALTIMORE AVE 828 S BUFFALO AVE 3300 E 91ST ST 3240 E 89TH ST 8835 S BUFFALO AVE 8837 S BUFFALO AVE 8837 S BUFFALO AVE 8843 S BUFFALO AVE 8843 S BUFFALO AVE 8843 S BUFFALO AVE 8843 S BUFFALO AVE 8857 S BUFFALO AVE 8931 S BALTIMORE AVE 8931 S BALTIMORE AVE 8931 S BALTIMORE AVE 8933 S BALTIMORE AVE | Owned by City | | RS-2 RS-2 RS-2 B3-2 RT-4 B1-5 RT-4 RT-3.5 RS-3 RS-2 RT-4 RT-3.5 RT-3.5 RT-3.5 RT-3.5 RT-3.5 RT-4 RT-4 | 10 SOUTH CHICAGO 10 SOUTH DEERING 10 SOUTH CHICAGO | Verified Verified Partially Verified Unverified | 7/9/2002 - |
| 26-07-161-016-0000 26-05-113-011-0000 21-31-422-038-0000 21-31-422-038-0000 21-31-422-038-0000 26-06-225-017-0000 26-06-225-017-0000 26-05-102-034-0000 26-05-102-034-0000 26-05-109-032-0000 26-05-109-032-0000 26-05-103-018-0000 26-05-103-018-0000 26-05-103-018-0000 26-05-103-018-0000 26-05-103-018-0000 26-06-219-007-0000 26-06-219-008-0000 26-06-219-018-0000 26-06-219-018-0000 26-06-219-018-0000 26-06-219-018-0000 26-06-219-018-0000 | 10037 S COMMERCIAL AVE 3329 E 91ST ST 2818 E 87TH ST 2818 E 87TH ST 2818 E 87TH ST 9004 S BALTIMORE AVE 9114 S BALTIMORE AVE 9036 S BALTIMORE AVE 8828 S BUFFALO AVE 8828 S BUFFALO AVE 3300 E 91ST ST 3310 E 91ST ST 3310 E 91ST ST 3831 S BUFFALO AVE 8837 S BUFFALO AVE 8839 S BALTIMORE AVE 8939 S BALTIMORE AVE 8939 S BRANDON AVE 8906 S BURLEY AVE | Owned by City | | RS-2 RS-2 RS-2 RT-4 B1-5 RT-4 RT-3.5 RS-2 RS-2 RT-3.5 RT-3.5 RT-3.5 RT-3.5 RT-4 RT-4 RT-4 | 10 SOUTH CHICAGO | Verified Verified Partially Verified Unverified | 7/9/2002 - |
| 26-07-161-016-0000 26-05-113-011-0000 21-31-422-035-0000 21-31-422-035-0000 25-06-225-017-0000 26-06-225-017-0000 26-06-225-017-0000 26-05-102-034-0000 26-05-102-034-0000 26-05-109-032-0000 26-05-109-032-0000 26-05-103-018-0000 26-05-103-018-0000 26-05-103-018-0000 26-05-103-018-0000 26-05-103-018-0000 26-05-103-018-0000 26-06-219-007-0000 26-06-219-008-0000 26-06-219-018-0000 26-06-220-015-0000 26-06-220-015-0000 26-06-220-023-0000 26-06-220-023-0000 | 10037 S COMMERCIAL AVE 3329 E 91ST ST 2818 E 87TH ST 2818 E 87TH ST 2818 E 87TH ST 9004 S BALTIMORE AVE 9114 S BALTIMORE AVE 9036 S BALTIMORE AVE 8828 S BUFFALO AVE 9016 S BUFFALO AVE 3300 E 91ST ST 3310 E 91ST ST 3310 E 91ST ST 3310 E 91ST ST 8835 S BUFFALO AVE 8837 S BUFFALO AVE 8837 S BUFFALO AVE 8837 S BUFFALO AVE 8837 S BUFFALO AVE 8829 S BALTIMORE AVE 8929 S BALTIMORE AVE 8931 S BALTIMORE AVE 8939 S BRANDON AVE 8930 S BURLEY AVE 8936 S BURLEY AVE | Owned by City | | RS-2 RS-2 RS-2 RS-2 RT-4 RT-4 RT-3.5 RS-2 RS-2 RS-2 RT-4 RT-3.5 RT-3.5 RT-3.5 RT-3.5 RT-3.5 RT-4 RT-4 RT-4 RT-4 | 10 SOUTH CHICAGO 10 SOUTH DEERING 10 SOUTH CHICAGO | Verified Verified Verified Partially Verified Unverified | 7/9/2002 - |
| 26-07-161-016-0000 26-05-113-011-0000 21-31-422-038-0000 21-31-422-038-0000 26-06-225-017-0000 26-06-225-017-0000 26-06-225-024-0000 26-05-108-025-0000 26-05-109-034-0000 26-05-109-034-0000 26-05-103-031-0000 26-05-103-018-0000 26-05-103-018-0000 26-05-103-018-0000 26-05-103-018-0000 26-05-103-018-0000 26-06-219-016-0000 26-06-219-016-0000 26-06-219-016-0000 26-06-220-015-0000 26-06-220-015-0000 26-06-220-015-0000 26-06-220-015-0000 26-06-220-015-0000 | 10037 S COMMERCIAL AVE 3329 E 91ST ST 2818 E 87TH ST 2818 E 87TH ST 9004 S BALTIMORE AVE 9114 S BALTIMORE AVE 9114 S BALTIMORE AVE 9036 S BALTIMORE AVE 8828 S BUFFALO AVE 9016 S BUFFALO AVE 3300 E 91ST ST 3310 E 91ST ST 3240 E 89TH ST 8835 S BUFFALO AVE 8843 S BUFFALO AVE 8843 S BUFFALO AVE 8843 S BUFFALO AVE 8857 S BUFFALO AVE 8857 S BUFFALO AVE 8857 S BUFFALO AVE 8857 S BUFFALO AVE 8858 S BUFFALO AVE 8859 S BALTIMORE AVE 8931 S BALTIMORE AVE 8939 S BRANDON AVE 8906 S BURLEY AVE 8906 S BURLEY AVE 8906 S BURLEY AVE | Owned by City | | RS-2 RS-2 RS-2 RT-4 B3-2 RT-4 B1-5 RT-3.5 RS-2 RT-4 RT-3.5 RT-3.5 RT-3.5 RT-3.5 RT-4 RT-4 RT-4 RT-4 RT-4 RT-4 RT-4 RT-4 | 10 SOUTH CHICAGO 10 SOUTH DEERING 10 SOUTH CHICAGO | Verified Verified Partially Verified Unverified | 7/9/2002 - |
| 26-07-161-016-0000 26-05-113-011-0000 21-31-422-038-0000 21-31-422-038-0000 26-06-225-012-0000 26-06-225-017-0000 26-06-225-017-0000 26-05-102-034-0000 26-05-102-034-0000 26-05-109-032-0000 26-05-109-032-0000 26-05-103-018-0000 26-05-103-018-0000 26-05-103-018-0000 26-05-103-018-0000 26-06-219-007-0000 26-06-219-008-0000 26-06-219-008-0000 26-06-219-018-0000 26-06-220-038-0000 26-06-220-038-0000 26-06-220-038-0000 26-06-220-038-0000 26-06-220-038-0000 26-06-220-038-0000 26-06-220-038-0000 26-06-220-038-0000 26-06-220-038-0000 | 10037 S COMMERCIAL AVE 3329 E 91ST ST 2818 E 87TH ST 2818 E 87TH ST 9004 S BALTIMORE AVE 9114 S BALTIMORE AVE 9036 S BALTIMORE AVE 8828 S BUFFALO AVE 8828 S BUFFALO AVE 3300 E 91ST ST 3310 E 91ST ST 3310 E 91ST ST 33240 E 89TH ST 8835 S BUFFALO AVE 8837 S BUFFALO AVE 8857 S BUFFALO AVE 8857 S BUFFALO AVE 8857 S BUFFALO AVE 8857 S BUFFALO AVE 8939 S BALTIMORE AVE 8939 S BALTIMORE AVE 8939 S BRANDON AVE 8906 S BURLEY AVE 8942 S BURLEY AVE 8942 S BURLEY AVE 9942 S BURLEY AVE | Owned by City | | RS-2 RS-2 RS-2 RT-4 B3-2 RT-4 RT-3.5 RS-3 RS-2 RS-2 RT-4 RT-3.5 RT-3.5 RT-3.5 RT-4 RT-4 RT-4 RT-4 RT-4 RT-4 RT-4 RT-4 | 10 SOUTH CHICAGO | Verified Verified Partially Verified Unverified | 7/9/2002 - |
| 26-07-161-016-0000 26-05-113-011-0000 21-31-422-035-0000 21-31-422-038-0000 25-06-225-017-0000 26-06-225-017-0000 26-05-102-034-0000 26-05-102-034-0000 26-05-109-032-0000 26-05-109-032-0000 26-05-103-018-0000 26-05-103-018-0000 26-05-103-018-0000 26-05-103-018-0000 26-05-103-018-0000 26-05-103-018-0000 26-05-103-018-0000 26-06-219-007-0000 26-06-219-008-0000 26-06-220-018-0000 26-06-220-018-0000 26-06-220-038-0000 26-06-220-038-0000 26-06-210-00000 26-06-210-00000 26-06-210-010000 26-06-220-038-0000 26-06-220-038-0000 26-05-113-037-00000 26-05-113-037-00000 | 10037 S COMMERCIAL AVE 3329 E 91ST ST 2818 E 87TH ST 2818 E 87TH ST 2818 E 87TH ST 9004 S BALTIMORE AVE 9114 S BALTIMORE AVE 9036 S BALTIMORE AVE 8828 S BUFFALO AVE 9016 S BUFFALO AVE 3300 E 91ST ST 3310 E 91ST ST 3310 E 91ST ST 3310 E 91ST ST 8835 S BUFFALO AVE 8837 S BUFFALO AVE 8837 S BUFFALO AVE 8837 S BUFFALO AVE 8837 S BUFFALO AVE 8829 S BALTIMORE AVE 8929 S BALTIMORE AVE 8931 S BALTIMORE AVE 8931 S BALTIMORE AVE 8939 S BRANDON AVE 8906 S BURLEY AVE 8926 S BURLEY AVE 8942 S BURLEY AVE 8942 S BURLEY AVE 9136 S MACKINAW AVE 3112 S BURLEY AVE | Owned by City | | RS-2 RS-2 RS-2 RS-3 RS-3 RS-3 RS-3 RS-2 RS-2 RT-4 RT-3.5 RT-3.5 RT-3.5 RT-4 RT-4 RT-4 RT-4 RT-4 RT-4 RT-4 RT-4 | 10 SOUTH CHICAGO | Verified Verified Verified Partially Verified Unverified | 7/9/2002 - |
| 26-07-161-016-0000 26-05-113-011-0000 21-31-422-038-0000 21-31-422-038-0000 26-06-225-017-0000 26-06-225-017-0000 26-06-225-024-0000 26-05-102-034-0000 26-05-109-038-0000 26-05-109-038-0000 26-05-103-038-0000 26-05-103-018-0000 26-05-103-018-0000 26-05-103-018-0000 26-05-103-018-0000 26-05-103-018-0000 26-06-219-018-0000 26-06-219-018-0000 26-06-219-018-0000 26-06-220-031-0000 26-06-220-031-0000 26-06-220-031-0000 26-06-220-031-0000 26-06-220-031-0000 26-06-220-031-0000 26-06-220-031-0000 26-06-220-031-0000 26-06-220-031-0000 26-06-220-031-0000 26-06-219-016-0000 | 10037 S COMMERCIAL AVE 3329 E 91ST ST 2818 E 87TH ST 2818 E 87TH ST 9004 S BALTIMORE AVE 9114 S BALTIMORE AVE 9114 S BALTIMORE AVE 9036 S BALTIMORE AVE 8828 S BUFFALO AVE 9016 S BUFFALO AVE 3300 E 91ST ST 3310 E 91ST ST 3310 E 91ST ST 3240 E 89TH ST 8835 S BUFFALO AVE 8843 S BUFFALO AVE 8843 S BUFFALO AVE 8843 S BUFFALO AVE 8843 S BUFFALO AVE 8857 S BUFFALO AVE 8857 S BUFFALO AVE 8857 S BUFFALO AVE 8858 S BUFFALO AVE 8859 S BALTIMORE AVE 8931 S BALTIMORE AVE 8939 S BRANDON AVE 8906 S BURLEY AVE 8942 S BURLEY AVE 8942 S BURLEY AVE 8942 S BURLEY AVE 9943 S MACKINAW AVE 3131 E 92DN ST 8901 S MACKINAW AVE | Owned by City | | RS-2 RS-2 RS-2 RT-4 B3-2 RT-4 B1-5 RT-3.5 RS-2 RT-4 RT-3.5 RT-3.5 RT-3.5 RT-4 RT-4 RT-4 RT-4 RT-4 RT-4 RT-4 RT-4 | 10 SOUTH CHICAGO 10 SOUTH DEERING 10 SOUTH CHICAGO | Verified Verified Partially Verified Unverified | 7/9/2002 - |
| 26-07-161-016-0000 26-05-113-011-0000 21-31-422-038-0000 21-31-422-038-0000 21-31-422-038-0000 26-06-225-017-0000 26-06-225-017-0000 26-05-102-034-0000 26-05-102-034-0000 26-05-109-032-0000 26-05-109-032-0000 26-05-103-018-0000 26-05-103-018-0000 26-05-103-018-0000 26-05-103-018-0000 26-05-103-018-0000 26-06-219-007-0000 26-06-219-008-0000 26-06-219-008-0000 26-06-220-031-0000 26-06-220-031-0000 26-06-220-031-0000 26-06-220-031-0000 26-06-220-031-0000 26-05-113-023-0000 26-05-113-023-0000 26-05-113-023-0000 26-05-113-023-0000 26-05-113-023-0000 26-05-113-023-0000 26-05-113-023-0000 26-05-113-023-0000 26-05-113-023-0000 26-05-113-023-0000 26-05-113-023-0000 | 10037 S COMMERCIAL AVE 3329 E 91ST ST 2818 E 87TH ST 2818 E 87TH ST 2818 E 87TH ST 9004 S BALTIMORE AVE 9114 S BALTIMORE AVE 9036 S BALTIMORE AVE 8828 S BUFFALO AVE 8828 S BUFFALO AVE 3300 E 91ST ST 3310 E 91ST ST 3310 E 91ST ST 33240 E 99TH ST 8835 S BUFFALO AVE 8837 S BUFFALO AVE 8837 S BUFFALO AVE 8837 S BUFFALO AVE 8837 S BUFFALO AVE 8939 S BALTIMORE AVE 8939 S BALTIMORE AVE 8939 S BRANDON AVE 8906 S BURLEY AVE 8942 S BURLEY AVE 8913 S MACKINAW AVE 3312 E 92ND ST 8901 S MACKINAW AVE 8337 S BURLEY AVE | Owned by City | | RS-2 RS-2 RS-2 RS-2 RT-4 RT-3.5 RS-3 RS-2 RS-2 RT-4 RT-3.5 RT-3.5 RT-4 RT-3.5 RT-4 RT-4 RT-4 RT-4 RT-4 RT-4 RS-2 RS-2 RS-2 RS-2 RS-2 | 10 SOUTH CHICAGO | Verified Verified Partially Verified Unverified | 7/9/2002 - |
| 26-07-161-016-0000 26-05-113-011-0000 21-31-422-038-0000 21-31-422-038-0000 25-06-225-017-0000 26-06-225-017-0000 26-06-225-017-0000 26-05-102-034-0000 26-05-102-034-0000 26-05-109-032-0000 26-05-109-032-0000 26-05-103-018-0000 26-05-103-018-0000 26-05-103-018-0000 26-05-103-018-0000 26-05-103-018-0000 26-06-219-007-00000 26-06-219-008-0000 26-06-220-018-0000 26-06-220-018-0000 26-06-220-038-0000 26-06-220-038-0000 26-05-113-037-0000 26-05-113-037-0000 26-05-110-010-0000 26-05-110-010-0000 26-05-110-010-0000 26-05-110-010-0000 26-05-110-010-0000 26-05-110-010-0000 26-05-110-010-0000 26-05-110-010-0000 26-03-307-010-0000 | 10037 S COMMERCIAL AVE 3329 E 91ST ST 2818 E 87TH ST 2818 E 87TH ST 2818 E 87TH ST 9004 S BALTIMORE AVE 9114 S BALTIMORE AVE 9036 S BALTIMORE AVE 8828 S BUFFALO AVE 8828 S BUFFALO AVE 3300 E 91ST ST 3310 E 91ST ST 3310 E 91ST ST 3835 S BUFFALO AVE 8837 S BUFFALO AVE 8839 S BALTIMORE AVE 8929 S BALTIMORE AVE 89391 S BALTIMORE AVE 89391 S BALTIMORE AVE 89395 S BUFFALO AVE 89396 S BURLEY AVE 8942 S BURLEY AVE 8942 S BURLEY AVE 8942 S BURLEY AVE 8942 S BURLEY AVE 8943 S BUFFALO SI 8901 S MACKINAW AVE 3312 E 92ND ST 8901 S MACKINAW AVE 3357 S BURLEY AVE 12637 S COMMERCIAL AVE | Owned by City | | RS-2 RS-2 RS-2 RS-3 RS-3 RS-3 RS-3 RS-2 RS-2 RS-4 RT-3.5 RT-3.5 RT-4 RT-3.5 RT-4 RT-4 RT-4 RT-4 RT-4 RT-4 RT-4 RT-4 | 10 SOUTH CHICAGO | Verified Verified Verified Partially Verified Unverified | 7/9/2002 - |
| 26-07-161-016-0000 26-05-113-011-0000 21-31-422-038-0000 21-31-422-038-0000 26-06-225-017-0000 26-06-225-017-0000 26-06-225-024-0000 26-05-102-034-0000 26-05-109-032-0000 26-05-109-032-0000 26-05-109-032-0000 26-05-109-031-0000 26-05-103-018-0000 26-05-103-018-0000 26-05-103-018-0000 26-05-103-018-0000 26-05-103-018-0000 26-06-219-018-0000 26-06-219-018-0000 26-06-219-018-0000 26-06-219-018-0000 26-06-219-018-0000 26-06-219-018-0000 26-05-113-037-0000 26-05-113-037-0000 26-05-113-037-0000 26-05-113-037-0000 26-05-113-037-0000 26-05-113-037-0000 26-05-113-037-0000 26-03-037-010-0000 21-32-201-019-0000 | 10037 S COMMERCIAL AVE 3329 E 91ST ST 2818 E 87TH ST 2818 E 87TH ST 9004 S BALTIMORE AVE 9114 S BALTIMORE AVE 9114 S BALTIMORE AVE 8828 S BUFFALO AVE 9036 S BUFFALO AVE 3300 E 91ST ST 3310 E 91ST ST 3310 E 91ST ST 3240 E 89TH ST 8835 S BUFFALO AVE 8843 S BUFFALO AVE 8857 S BUFFALO AVE 8857 S BUFFALO AVE 8857 S BUFFALO AVE 8931 S BALTIMORE AVE 8931 S BALTIMORE AVE 8939 S BRANDON AVE 8906 S BURLEY AVE 8906 S BURLEY AVE 8916 S MACKINAW AVE 8312 F 92ND ST 8901 S MACKINAW AVE 8337 S BUFFALO AVE 8357 S BUFFALO AVE | Owned by City | | RS-2 RS-2 RS-2 RT-4 B3-2 RT-4 B1-5 RT-3.5 RS-2 RS-2 RT-4 RT-3.5 RT-3.5 RT-3.5 RT-3.5 RT-4 RT-4 RT-4 RT-4 RT-4 RT-4 RT-4 RS-2 RS-2 RS-2 RS-2 RS-2 RS-2 RS-2 RT-4 RT-4 RS-2 RS-2 RS-2 RS-2 RS-2 RS-2 RS-2 RS-2 | 10 SOUTH CHICAGO 10 SOUTH DEERING 10 SOUTH CHICAGO | Verified Verified Partially Verified Unverified | 7/9/2002 - |
| 26-07-161-016-0000 26-05-113-011-0000 21-31-422-038-0000 21-31-422-038-0000 21-31-422-038-0000 26-06-225-017-0000 26-06-225-017-0000 26-06-102-034-0000 26-05-102-034-0000 26-05-109-032-0000 26-05-109-032-0000 26-05-103-018-0000 26-05-103-018-0000 26-05-103-018-0000 26-05-103-018-0000 26-06-219-007-0000 26-06-219-008-0000 26-06-219-008-0000 26-06-219-008-0000 26-06-219-008-0000 26-06-220-038-0000 26-06-220-038-0000 26-06-219-008-0000 26-06-219-008-0000 26-06-219-008-0000 26-06-219-008-0000 26-06-219-008-0000 26-06-219-008-0000 26-06-219-008-0000 26-06-31-30-307-0000 26-06-31-30-307-0000 26-05-113-037-0000 26-05-113-037-0000 26-05-113-037-0000 26-05-103-001-00000 21-32-201-019-0000 26-31-30-7010-00000 26-31-30-7010-00000 26-31-31-201-000000 26-31-401-047-0000 | 10037 S COMMERCIAL AVE 3329 E 91ST ST 2818 E 87TH ST 2818 E 87TH ST 2818 E 87TH ST 9004 S BALTIMORE AVE 9114 S BALTIMORE AVE 9036 S BALTIMORE AVE 8828 S BUFFALO AVE 8828 S BUFFALO AVE 3300 E 91ST ST 3310 E 91ST ST 3310 E 91ST ST 33240 E 99TH ST 8835 S BUFFALO AVE 8837 S BUFFALO AVE 8939 S BALTIMORE AVE 8939 S BALTIMORE AVE 8939 S BRANDON AVE 8906 S BURLEY AVE 8942 S BURLEY AVE 8942 S BURLEY AVE 9312 E 92ND ST 8942 S BURLEY AVE 9315 S ANGKINAW AVE 3312 E 92ND ST 8931 S BALTIMORE AVE 8935 S BURLEY AVE | Owned by City | | RS-2 RS-2 RS-2 RS-2 RT-4 B3-2 RT-4 RT-3.5 RS-2 RS-2 RS-2 RT-4 RT-3.5 RT-3.5 RT-4 RT-4 RT-4 RT-4 RT-4 RT-4 RT-4 RT-4 | 10 SOUTH CHICAGO | Verified Verified Verified Partially Verified Unverified | 7/9/2002 - |
| 26-07-161-016-0000 26-05-113-011-0000 21-31-422-038-0000 21-31-422-038-0000 26-06-225-017-0000 26-06-225-017-0000 26-06-225-024-0000 26-05-102-034-0000 26-05-109-032-0000 26-05-109-032-0000 26-05-109-032-0000 26-05-109-031-0000 26-05-103-018-0000 26-05-103-018-0000 26-05-103-018-0000 26-05-103-018-0000 26-05-103-018-0000 26-06-219-018-0000 26-06-219-018-0000 26-06-219-018-0000 26-06-219-018-0000 26-06-219-018-0000 26-06-219-018-0000 26-05-113-037-0000 26-05-113-037-0000 26-05-113-037-0000 26-05-113-037-0000 26-05-113-037-0000 26-05-113-037-0000 26-05-113-037-0000 26-03-037-010-0000 21-32-201-019-0000 | 10037 S COMMERCIAL AVE 3329 E 91ST ST 2818 E 87TH ST 2818 E 87TH ST 9004 S BALTIMORE AVE 9114 S BALTIMORE AVE 9114 S BALTIMORE AVE 8828 S BUFFALO AVE 9036 S BUFFALO AVE 3300 E 91ST ST 3310 E 91ST ST 3310 E 91ST ST 3240 E 89TH ST 8835 S BUFFALO AVE 8843 S BUFFALO AVE 8857 S BUFFALO AVE 8857 S BUFFALO AVE 8857 S BUFFALO AVE 8931 S BALTIMORE AVE 8931 S BALTIMORE AVE 8939 S BRANDON AVE 8906 S BURLEY AVE 8906 S BURLEY AVE 8916 S MACKINAW AVE 8312 F 92ND ST 8901 S MACKINAW AVE 8337 S BUFFALO AVE 8357 S BUFFALO AVE | Owned by City | | RS-2 RS-2 RS-2 RT-4 B3-2 RT-4 B1-5 RT-3.5 RS-2 RS-2 RT-4 RT-3.5 RT-3.5 RT-3.5 RT-3.5 RT-4 RT-4 RT-4 RT-4 RT-4 RT-4 RT-4 RS-2 RS-2 RS-2 RS-2 RS-2 RS-2 RS-2 RT-4 RT-4 RS-2 RS-2 RS-2 RS-2 RS-2 RS-2 RS-2 RS-2 | 10 SOUTH CHICAGO | Verified Verified Partially Verified Unverified | 7/9/2002 - |
| 26-07-161-016-0000 26-05-113-011-0000 21-31-422-038-0000 21-31-422-038-0000 25-06-225-017-0000 26-06-225-017-0000 26-06-225-017-0000 26-05-102-034-0000 26-05-102-034-0000 26-05-109-032-0000 26-05-109-032-0000 26-05-103-018-0000 26-05-103-018-0000 26-05-103-018-0000 26-05-103-018-0000 26-05-103-018-0000 26-06-219-007-0000 26-06-219-008-0000 26-06-219-008-0000 26-06-220-018-0000 26-06-220-018-0000 26-06-220-018-0000 26-06-219-019-0000 26-05-103-019-0000 26-05-103-019-0000 26-05-103-019-0000 26-05-103-019-0000 26-05-113-037-0000 26-05-110-019-0000 26-05-110-019-0000 26-30-307-010-0000 21-32-202-016-00000 21-32-202-016-00000 21-32-202-104-00000 21-32-205-0002-00000 | 10037 S COMMERCIAL AVE 3329 E 91ST ST 2818 E 87TH ST 2818 E 87TH ST 2818 E 87TH ST 9004 S BALTIMORE AVE 9114 S BALTIMORE AVE 9036 S BALTIMORE AVE 9036 S BALTIMORE AVE 8828 S BUFFALO AVE 3300 E 91ST ST 3310 E 91ST ST 3310 E 91ST ST 3310 E 91ST ST 8835 S BUFFALO AVE 8837 S BUFFALO AVE 8929 S BALTIMORE AVE 89391 S BALTIMORE AVE 89391 S BALTIMORE AVE 89395 S BALTIMORE AVE 89395 S BUFFALO AVE 8942 S BURLEY AVE 8942 S BURLEY AVE 8942 S BURLEY AVE 8942 S BURLEY AVE 8943 S BUFFALO AVE 3312 E 92ND ST 8901 S MACKINAW AVE 3312 E 92ND ST 8901 S MACKINAW AVE 3337 S BURLEY AVE 12637 S COMMERCIAL AVE 8343 S BUFFALO AVE 13464 S BALTIMORE AVE 8443 S BUFFALO AVE | Owned by City | | RS-2 RS-2 RS-2 RS-2 RT-4 RT-3.5 RS-3 RS-2 RS-2 RT-4 RT-3.5 RT-3.5 RT-3.5 RT-4 RT-4 RT-4 RT-4 RT-4 RT-4 RT-4 RT-4 | 10 SOUTH CHICAGO | Verified Verified Partially Verified Unverified | 7/9/2002 - |
| 26-07-161-016-0000 26-05-113-011-0000 21-31-422-038-0000 21-31-422-038-0000 26-06-225-012-0000 26-06-225-017-0000 26-06-225-017-0000 26-05-102-034-0000 26-05-102-034-0000 26-05-109-032-0000 26-05-109-032-0000 26-05-103-015-0000 26-05-103-015-0000 26-05-103-015-0000 26-05-103-015-0000 26-06-219-007-0000 26-06-219-007-0000 26-06-219-007-0000 26-06-219-007-0000 26-06-219-007-0000 26-06-219-007-0000 26-06-219-007-0000 26-06-219-007-0000 26-06-219-007-0000 26-06-219-007-0000 26-06-220-015-0000 26-06-220-015-0000 26-05-113-029-0000 26-05-113-029-0000 26-05-106-001-0000 21-32-201-019-0000 21-32-201-019-0000 21-32-205-007-00000 21-32-205-007-00000 21-32-205-007-00000 21-32-205-007-00000 21-32-205-007-00000 21-32-205-007-00000 21-32-205-007-00000 21-32-205-007-00000 21-32-205-007-00000 21-32-205-007-00000 21-32-205-007-00000 | 10037 S COMMERCIAL AVE 3329 E 91ST ST 2818 E 87TH ST 2818 E 87TH ST 9004 S BALTIMORE AVE 9014 S BALTIMORE AVE 9036 S BALTIMORE AVE 9036 S BALTIMORE AVE 9036 S BALTIMORE AVE 9036 S BALTIMORE AVE 3300 E 91ST ST 3310 E 91ST ST 3240 E 89TH ST 8835 S BUFFALO AVE 8837 S BUFFALO AVE 8837 S BUFFALO AVE 8837 S BUFFALO AVE 8837 S BUFFALO AVE 8931 S BALTIMORE AVE 8931 S BALTIMORE AVE 8931 S BALTIMORE AVE 8939 S BRANDON AVE 8936 S BURLEY AVE 9936 S BURLEY AVE 9936 S BURLEY AVE 9136 S MACKINAW AVE 3375 S BURLEY AVE 1346 S BUFFALO AVE 8337 S BURLEY AVE 13464 S BALTIMORE AVE 8337 S BURLEY AVE 9136 S BURLEY AVE | Owned by City | | RS-2 RS-2 RS-2 RT-4 B3-2 RT-4 B1-5 RT-3-5 RT-3-5 RT-3-5 RT-3-5 RT-3-5 RT-3-5 RT-4 RT-4 RT-4 RT-4 RT-4 RS-2 RS-2 RS-2 RS-2 RT-4 RS-2 RS-2 RT-4 RT-4 RS-2 RS-2 RT-4 RS-2 RS-2 RT-4 RS-2 RS-2 RT-4 RS-2 RS-2 RT-4 RS-2 RS-2 RS-2 RS-2 RT-4 RS-2 RS-2 RS-2 RS-2 RT-4 RS-3 RS-2 RS-2 RS-2 RS-2 RS-2 RS-2 RS-2 RS-2 | 10 SOUTH CHICAGO 10 SOUTH CHERING 10 SOUTH CHICAGO | Verified Verified Partially Verified Unverified | 7/9/2002 - |
| 26-07-161-016-0000 26-05-113-011-0000 21-31-422-038-0000 21-31-422-038-0000 26-06-225-012-0000 26-06-225-017-0000 26-06-225-017-0000 26-05-102-034-0000 26-05-102-034-0000 26-05-109-032-0000 26-05-109-032-0000 26-05-109-032-0000 26-05-103-018-0000 26-05-103-018-0000 26-05-103-018-0000 26-05-103-018-0000 26-05-103-018-0000 26-06-219-018-0000 26-06-219-018-0000 26-06-219-018-0000 26-06-219-018-0000 26-06-219-018-0000 26-06-219-018-0000 26-06-219-018-0000 26-06-219-018-0000 26-06-219-018-0000 26-06-219-018-0000 26-06-219-018-0000 26-05-113-029-0000 26-05-113-029-0000 26-03-07-010-0000 21-32-202-016-0000 26-31-31-01-00000 26-31-31-01-00000 21-32-205-002-0000 21-32-205-002-0000 21-32-205-002-0000 21-32-205-002-0000 21-32-205-002-0000 21-32-205-002-0000 21-32-205-002-0000 21-32-205-002-0000 21-32-205-002-0000 | 10037 S COMMERCIAL AVE 3329 E 91ST ST 2818 E 87TH ST 2818 E 87TH ST 9004 S BALTIMORE AVE 9114 S BALTIMORE AVE 9036 S BALTIMORE AVE 8828 S BUFFALO AVE 9036 S BUFFALO AVE 3300 E 91ST ST 3310 E 91ST ST 3310 E 91ST ST 3240 E 89TH ST 8835 S BUFFALO AVE 8843 S BUFFALO AVE 8857 S BUFFALO AVE 8857 S BUFFALO AVE 8857 S BUFFALO AVE 8931 S BALTIMORE AVE 8931 S BALTIMORE AVE 8931 S BALTIMORE AVE 8936 S BANDON AVE 8906 S BURLEY AVE 8936 S BANDON AVE 8906 S BURLEY AVE 9136 S MACKINAW AVE 3312 F 92ND ST 9915 MACKINAW AVE 3357 S BURLEY AVE 12637 S COMMERCIAL AVE 8343 S BUFFALO AVE 13464 S BALTIMORE AVE 8403 S BURFALO AVE 8434 S BUFFALO AVE | Owned by City | | RS-2 RS-2 RS-2 RT-4 B3-2 RT-4 RT-3.5 RS-3 RS-2 RT-4 RT-3.5 RT-3.5 RT-3.5 RT-3.5 RT-4 RT-4 RT-4 RT-4 RT-4 RS-2 RS-2 RT-4 RT-4 RS-2 RT-4 RS-2 RT-4 RS-2 RT-4 RS-2 RT-4 RS-2 RT-4 RS-2 RT-4 RS-2 RT-4 RS-2 RT-4 RS-2 RT-4 RS-2 RT-4 RS-2 RT-4 RS-2 RT-4 RS-2 RT-4 RS-2 RT-4 RS-2 RT-4 RS-2 RT-4 RS-2 RT-4 RS-2 RT-4 RS-2 RS-2 RT-4 RS-2 RS-2 RT-4 RS-2 RS-2 RS-2 RS-2 RT-4 RS-2 RS-2 RS-2 RS-2 RT-4 RS-2 RS-2 RS-2 RS-2 RS-2 RS-2 RS-2 RS-2 | 10 SOUTH CHICAGO 10 SOUTH CHERING 10 SOUTH CHICAGO | Verified Verified Partially Verified Unverified | 7/9/2002 - |
| 26-07-161-016-0000 26-05-113-011-0000 21-31-422-038-0000 21-31-422-038-0000 21-31-422-038-0000 26-06-225-017-0000 26-06-225-017-0000 26-06-225-024-0000 26-05-102-034-0000 26-05-109-032-0000 26-05-109-032-0000 26-05-103-018-0000 26-05-103-018-0000 26-05-103-018-0000 26-05-103-018-0000 26-05-103-018-0000 26-06-219-007-0000 26-06-219-008-0000 26-06-219-008-0000 26-06-219-008-0000 26-06-220-031-0000 26-06-220-031-0000 26-06-220-031-0000 26-05-113-023-0000 26-05-113-023-0000 26-05-113-023-0000 26-05-113-023-0000 26-05-113-023-0000 26-05-113-023-0000 26-05-113-023-0000 26-05-113-023-0000 26-05-113-023-0000 26-05-113-023-0000 26-05-113-023-0000 26-05-113-023-0000 26-05-113-023-0000 21-32-205-016-0000 21-32-205-016-0000 21-32-205-016-0000 21-32-205-017-0000 21-32-205-017-0000 21-32-205-017-0000 26-06-413-017-0000 26-06-413-017-0000 | 10037 S COMMERCIAL AVE 3329 E 91ST ST 2818 E 87TH ST 2818 E 87TH ST 2818 E 87TH ST 9004 S BALTIMORE AVE 9114 S BALTIMORE AVE 9036 S BALTIMORE AVE 9036 S BALTIMORE AVE 8282 S BUFFALO AVE 3300 E 91ST ST 3310 E 91ST ST 3310 E 91ST ST 33240 E 99TH ST 8835 S BUFFALO AVE 8837 S BUFFALO AVE 8837 S BUFFALO AVE 8837 S BUFFALO AVE 8837 S BUFFALO AVE 8929 S BALTIMORE AVE 8939 S BALTIMORE AVE 8939 S BRANDON AVE 8936 S BURLEY AVE 8942 S BURLEY AVE 8942 S BURLEY AVE 8942 S BURLEY AVE 8942 S BURLEY AVE 8943 S BUFFALO AVE 8343 S BUFFALO AVE 8343 S BURLEY AVE 8443 S BURLEY AVE | Owned by City | | RS-2 RS-2 RS-2 RS-2 RT-4 RT-3.5 RS-3 RS-2 RS-2 RS-2 RT-4 RT-3.5 RT-3.5 RT-3.5 RT-4 RT-4 RT-4 RT-4 RT-4 RT-4 RT-4 RT-4 | 10 SOUTH CHICAGO | Verified Verified Verified Partially Verified Unverified | 7/9/2002 - |
| 26-07-161-016-0000 26-05-113-011-0000 21-31-422-038-0000 21-31-422-038-0000 26-06-225-012-0000 26-06-225-017-0000 26-06-225-017-0000 26-05-102-034-0000 26-05-102-034-0000 26-05-103-034-0000 26-05-103-0315-0000 26-05-103-015-0000 26-05-103-015-0000 26-05-103-015-0000 26-05-103-015-0000 26-05-103-015-0000 26-06-219-016-0000 26-06-219-016-0000 26-06-220-031-0000 26-06-220-031-0000 26-06-220-031-0000 26-05-113-023-0000 26-05-113-023-0000 26-05-103-010000 26-05-103-010000 26-05-103-010000 26-05-103-010000 26-05-103-010000 26-05-113-029-0000 26-05-113-029-0000 26-05-106-0010000 21-32-201-010-0000 21-32-201-010-0000 21-32-205-037-00000 21-32-205-037-00000 21-32-205-037-00000 21-32-205-037-00000 21-32-205-037-00000 21-32-205-037-00000 21-32-205-037-00000 21-32-205-037-00000 21-32-205-037-00000 21-32-205-037-00000 21-36-06-413-0027-00000 26-06-413-0027-00000 26-06-413-0027-00000 | 10037 S COMMERCIAL AVE 3329 E 91ST ST 2818 E 87TH ST 2818 E 87TH ST 9004 S BALTIMORE AVE 9114 S BALTIMORE AVE 9114 S BALTIMORE AVE 9036 S BALTIMORE AVE 9036 S BALTIMORE AVE 8328 S BUFFALO AVE 3300 E 91ST ST 3310 E 91ST ST 3310 E 91ST ST 3240 E 89TH ST 8835 S BUFFALO AVE 8837 S BUFFALO AVE 8837 S BUFFALO AVE 8837 S BUFFALO AVE 8837 S BUFFALO AVE 8931 S BALTIMORE AVE 8931 S BALTIMORE AVE 8939 S BRANDON AVE 8906 S BURLEY AVE 9942 S BURLEY AVE 9316 S MACKINAW AVE 3375 S BURLEY AVE 1366 S MACKINAW AVE 3375 S BURLEY AVE 1364 S BALTIMORE AVE 8343 S BUFFALO AVE 8343 S BUFFALO AVE 8343 S BUFFALO AVE 8343 S BURLEY AVE 9136 S MACKINAW AVE 8343 S BUFFALO AVE 8343 S BURLEY AVE | Owned by City | | RS-2 RS-2 RS-2 RT-4 RT-4 RT-3.5 RS-2 RT-4 RT-3.5 RT-3.5 RT-3.5 RT-3.5 RT-4 RT-4 RT-4 RT-4 RT-4 RT-4 RT-4 RT-4 | 10 SOUTH CHICAGO | Verified Verified Partially Verified Unverified | 7/9/2002 - |
| 26-07-161-016-0000 26-05-113-011-0000 21-31-422-038-0000 21-31-422-038-0000 26-06-225-012-0000 26-06-225-017-0000 26-06-225-024-0000 26-05-102-034-0000 26-05-102-034-0000 26-05-109-032-0000 26-05-109-032-0000 26-05-109-032-0000 26-05-103-015-0000 26-05-103-015-0000 26-05-103-015-0000 26-05-103-015-0000 26-05-103-015-0000 26-06-219-015-0000 26-06-219-015-0000 26-06-219-015-0000 26-06-219-015-0000 26-06-219-015-0000 26-06-219-015-0000 26-05-113-023-0000 26-05-113-023-0000 26-05-113-023-0000 26-05-113-023-0000 26-05-113-023-0000 26-05-113-023-0000 26-05-113-023-0000 26-05-113-023-0000 26-05-113-023-0000 26-05-113-023-0000 26-05-113-037-0000 26-05-113-037-0000 26-05-113-037-0000 26-05-113-037-0000 26-05-113-037-0000 26-06-413-022-0000 21-32-205-037-0000 21-32-205-037-0000 21-31-217-035-0000 21-31-417-035-0000 21-31-417-035-0000 21-31-417-035-0000 | 10037 S COMMERCIAL AVE 3329 E 91ST ST 2818 E 87TH ST 2818 E 87TH ST 9004 S BALTIMORE AVE 9114 S BALTIMORE AVE 9036 S BALTIMORE AVE 8828 S BUFFALO AVE 9036 S BUFFALO AVE 3300 E 91ST ST 3310 E 91ST ST 3310 E 91ST ST 33240 E 89TH ST 8835 S BUFFALO AVE 8843 S BUFFALO AVE 8843 S BUFFALO AVE 8843 S BUFFALO AVE 8843 S BUFFALO AVE 8847 S BUFFALO AVE 8857 S BUFFALO AVE 8857 S BUFFALO AVE 8857 S BUFFALO AVE 8858 S BUFFALO AVE 8858 S BUFFALO AVE 8926 S BALTIMORE AVE 8931 S BALTIMORE AVE 8936 S BALTIMORE AVE 8936 S BURLEY AVE 8936 S BURLEY AVE 9136 S MACKINAW AVE 3312 E 92ND ST 9901 S MACKINAW AVE 3357 S BURLEY AVE 12637 S COMMERCIAL AVE 8343 S BUFFALO AVE 13464 S BALTIMORE AVE 8403 S BUFFALO AVE 13464 S BUFFALO AVE 13464 S BUFFALO AVE 13464 S BUFFALO AVE 13464 S BURLEY AVE 9238 S BURLEY AVE 9238 S BURLEY AVE | Owned by City Ow | | RS-2 RS-2 RS-2 RT-4 RT-3-5 RT-3-5 RT-3-5 RT-3-5 RT-3-5 RT-3-5 RT-3-5 RT-4 RT-4 RT-4 RT-4 RT-4 RS-2 RS-2 RT-4 RS-2 RT-4 RS-2 RT-4 RS-2 RT-4 RS-2 RT-4 RS-2 RT-4 RS-2 RT-4 RS-2 RT-4 RS-2 RT-4 RS-2 RT-4 RS-2 RT-4 RS-2 RT-4 RS-2 RT-4 RS-2 RT-4 RS-2 RT-4 RS-2 RT-4 RS-2 RT-4 RS-2 RT-4 RS-2 RT-4 RS-2 RT-4 RS-2 RT-4 RS-2 RT-4 RS-2 RT-4 RS-2 RT-4 RS-2 RT-4 RS-2 RT-4 RS-2 RT-4 RS-2 RT-4 RS-2 RT-4 RS-2 RT-4 RS-2 RT-4 RS-2 RT-4 RS-2 RT-4 RS-2 RT-4 RS-2 RT-4 RS-2 RT-4 RS-2 RT-4 RS-2 RT-4 RS-2 RT-4 RS-2 RT-4 RS-2 RT-4 RS-2 RT-4 RS-2 RT-4 RS-2 RT-4 RS-2 RT-4 RS-2 RT-4 RS-2 RT-4 RS-2 RT-4 RS-2 RT-4 RS-2 RT-4 RS-2 RT-4 RS-2 RT-4 RS-2 RT-4 RS-2 RT-4 RS-2 RT-4 RS-2 RT-4 RS-2 RT-4 RS-2 RT-4 RS-2 RT-4 RS-2 RT-4 RS-2 RT-4 RS-2 RT-4 RS-2 RT-4 RS-2 RT-4 RS-2 RT-4 RS-2 RT-4 RS-2 RT-4 RS-2 RT-4 RS-2 RT-4 RS-2 RT-4 RS-2 RT-4 RS-2 RT-4 RT-4 RT-4 RT-4 RT-4 RT-4 RT-4 RT-4 | 10 SOUTH CHICAGO | Verified Verified Partially Verified Unverified | 7/9/2002 - |
| 26-07-161-016-0000 26-05-113-011-0000 21-31-422-038-0000 21-31-422-038-0000 21-31-422-038-0000 26-06-225-017-0000 26-06-225-017-0000 26-06-210-034-0000 26-05-102-034-0000 26-05-109-032-0000 26-05-109-032-0000 26-05-109-032-0000 26-05-103-018-0000 26-05-103-018-0000 26-05-103-018-0000 26-05-103-018-0000 26-06-219-007-0000 26-06-219-008-0000 26-06-219-008-0000 26-06-219-008-0000 26-06-219-008-0000 26-06-219-008-0000 26-06-219-008-0000 26-06-219-018-0000 26-06-219-018-0000 26-06-219-018-0000 26-06-219-018-0000 26-05-113-029-0000 26-05-113-029-0000 26-05-113-029-0000 26-05-113-029-0000 26-05-106-001-0000 21-32-201-019-0000 21-32-205-002-0000 21-32-205-002-0000 21-32-205-002-0000 21-32-205-002-0000 21-32-205-002-0000 21-32-205-002-0000 21-31-205-003-0000 26-06-411-037-0000 26-06-411-037-0000 26-06-411-037-0000 25-13-12-06-036-0000 | 10037 S COMMERCIAL AVE 3329 E 91ST ST 2818 E 87TH ST 2818 E 87TH ST 2818 E 87TH ST 9004 S BALTIMORE AVE 9114 S BALTIMORE AVE 9036 S BALTIMORE AVE 9036 S BALTIMORE AVE 8828 S BUFFALO AVE 8330 E 91ST ST 3310 E 91ST ST 3310 E 91ST ST 33240 E 99TH ST 8835 S BUFFALO AVE 8837 S BUFFALO AVE 8837 S BUFFALO AVE 8837 S BUFFALO AVE 8837 S BUFFALO AVE 8929 S BALTIMORE AVE 8939 S BALTIMORE AVE 8939 S BALTIMORE AVE 8939 S BRANDON AVE 8936 S BURLEY AVE 8942 S BURLEY AVE 8942 S BURLEY AVE 8942 S BURLEY AVE 8943 S BUFFALO AVE 8331 S BALTIMORE AVE 8936 S BURLEY AVE 8945 S BURLEY AVE 8945 S BURLEY AVE 8945 S BURLEY AVE 8945 S BURLEY AVE 8941 S SAMCKINAW AVE 8337 S BURLEY AVE 8343 S BUFFALO AVE 8343 S BURLEY AVE 8343 S BURLEY AVE 8403 S BURLEY AVE 8404 S BURLEY AVE 8408 S BURLEY AVE 8408 S BURLEY AVE 8408 S BUFFALO AVE 8434 S BUFFALO AVE 8434 S BUFFALO AVE 8343 S BURLEY AVE 9283 S BURLEY AVE 9283 S BURLEY AVE | Owned by City | | RS-2 RS-2 RS-2 RS-2 RT-4 RT-3.5 RS-3 RS-2 RS-2 RS-2 RT-4 RT-3.5 RT-3.5 RT-3.5 RT-4 RT-4 RT-4 RT-4 RT-4 RT-4 RT-4 RT-4 | 10 SOUTH CHICAGO 10 SOUTH DEERING 10 SOUTH CHICAGO | Verified Verified Verified Partially Verified Unverified | 7/9/2002 - |
| 26-07-161-016-0000 26-05-113-011-0000 21-31-422-038-0000 21-31-422-038-0000 26-06-225-012-0000 26-06-225-017-0000 26-06-225-017-0000 26-05-102-034-0000 26-05-102-034-0000 26-05-103-032-0000 26-05-103-0315-0000 26-05-103-015-0000 26-05-103-015-0000 26-05-103-015-0000 26-05-103-015-0000 26-05-103-015-0000 26-06-219-016-0000 26-06-219-016-0000 26-06-220-031-0000 26-06-220-031-0000 26-06-220-031-0000 26-05-103-0000 26-05-103-0000 26-06-219-010-0000 26-06-220-031-0000 26-06-220-031-0000 26-06-220-031-0000 26-05-113-029-0000 26-05-113-029-0000 26-05-106-001-0000 21-32-201-019-0000 21-32-201-019-0000 21-32-205-037-0000 26-06-413-027-0000 26-06-413-027-0000 26-06-413-027-0000 26-06-413-027-0000 26-06-413-027-0000 26-06-413-027-0000 25-13-1427-038-0000 21-31-427-038-0000 21-31-427-038-0000 21-31-427-038-0000 21-31-427-038-0000 | 10037 S COMMERCIAL AVE 3329 E 91ST ST 2818 E 87TH ST 2818 E 87TH ST 9004 S BALTIMORE AVE 9114 S BALTIMORE AVE 9114 S BALTIMORE AVE 9036 S BALTIMORE AVE 828 S BUFFALO AVE 9016 S BUFFALO AVE 9300 E 91ST ST 3310 E 91ST ST 3310 E 91ST ST 3240 E 89TH ST 8835 S BUFFALO AVE 8837 S BUFFALO AVE 8931 S BALTIMORE AVE 8931 S BALTIMORE AVE 8931 S BALTIMORE AVE 8939 S BRANDON AVE 8940 S BURLEY AVE 9316 S MACKINAW AVE 3375 S BURLEY AVE 9316 S MACKINAW AVE 3375 S BURLEY AVE 1364 S BALTIMORE AVE 8343 S BUFFALO AVE 13464 S BALTIMORE AVE 8343 S BUFFALO AVE 13464 S BALTIMORE AVE 8343 S BUFFALO AVE 13464 S BALTIMORE AVE 8434 S BUFFALO AVE 8436 S BURLEY AVE 9403 S BURLEY AVE 9408 S BURLEY AVE 9238 S BURLEY AVE 9238 S BURLEY AVE | Owned by City | | RS-2 RS-2 RS-2 RT-4 B3-2 RT-4 RT-3.5 RS-3 RS-2 RT-4 RT-3.5 RT-3.5 RT-3.5 RT-4 RT-4 RT-4 RT-4 RT-4 RT-4 RT-4 RT-4 | 10 SOUTH CHICAGO | Verified Verified Partially Verified Unverified | 7/9/2002 - 8/16/1972 |
| 26-07-161-016-0000 26-05-113-011-0000 21-31-422-038-0000 21-31-422-038-0000 21-31-422-038-0000 26-06-225-017-0000 26-06-225-017-0000 26-05-102-034-0000 26-05-102-034-0000 26-05-109-032-0000 26-05-109-032-0000 26-05-103-015-0000 26-05-103-015-0000 26-05-103-015-0000 26-05-103-015-0000 26-05-103-015-0000 26-06-219-016-0000 26-06-219-016-0000 26-06-219-016-0000 26-06-219-016-0000 26-06-219-016-0000 26-05-113-023-0000 26-06-219-016-0000 26-05-113-023-0000 26-05-113-023-0000 26-05-113-023-0000 26-05-113-023-0000 26-05-113-023-0000 26-05-113-023-0000 26-05-113-023-0000 26-05-113-023-0000 26-05-113-023-0000 26-05-113-023-0000 26-06-113-023-0000 26-06-113-023-0000 26-06-113-023-0000 26-06-113-023-0000 21-31-205-002-0000 21-31-205-002-0000 21-31-205-002-0000 21-31-205-0010-0000 26-06-413-022-0000 26-06-413-027-0000 26-06-413-027-0000 25-06-413-027-0000 21-31-206-036-0000 21-31-206-036-0000 21-31-206-036-0000 21-31-206-036-0000 21-31-206-036-0000 21-31-206-036-0000 21-31-206-036-0000 25-06-419-011-0000 | 10037 S COMMERCIAL AVE 3329 E 91ST ST 2818 E 87TH ST 2818 E 87TH ST 9004 S BALTIMORE AVE 9114 S BALTIMORE AVE 9114 S BALTIMORE AVE 9036 S BALTIMORE AVE 8828 S BUFFALO AVE 9306 E 91ST ST 3310 E 91ST ST 3310 E 91ST ST 3310 E 91ST ST 33240 E 99TH ST 8835 S BUFFALO AVE 8843 S BUFFALO AVE 8843 S BUFFALO AVE 8843 S BUFFALO AVE 8843 S BUFFALO AVE 8857 S BUFFALO AVE 8857 S BUFFALO AVE 8857 S BUFFALO AVE 8858 S BUFFALO AVE 8859 S BALTIMORE AVE 8992 S BALTIMORE AVE 8993 S BRANDON AVE 8906 S BURLEY AVE 8906 S BURLEY AVE 9313 E 93ND ST 9901 S MACKINAW AVE 3312 E 93ND ST 9901 S MACKINAW AVE 3357 S BURLEY AVE 13464 S BALTIMORE AVE 8403 S BUFFALO AVE 8434 S BUFFALO AVE 13464 S BALTIMORE AVE 8403 S BUFFALO AVE 13464 S BALTIMORE AVE 8434 S BUFFALO AVE 13464 S BURLEY AVE 9238 S BURLEY AVE 9238 S BURLEY AVE 9238 S BURLEY AVE 9238 S BURLEY AVE | Owned by City Ow | | RS-2 RS-2 RS-2 RT-4 RT-3.5 RS-3 RS-2 RS-2 RT-4 RT-3.5 RT-3.5 RT-3.5 RT-4 RT-4 RT-4 RT-4 RT-4 RT-4 RT-4 RT-4 | 10 SOUTH CHICAGO 10 SOUTH DEERING 10 SOUTH CHICAGO | Verified Verified Partially Verified Unverified | 7/9/2002 - 8/16/1972 |
| 26-07-161-016-0000 26-05-113-011-0000 21-31-422-038-0000 21-31-422-038-0000 21-31-422-038-0000 26-06-225-017-0000 26-06-225-017-0000 26-06-212-017-0000 26-05-102-034-0000 26-05-103-032-0000 26-05-103-032-0000 26-05-103-018-0000 26-05-103-018-0000 26-05-103-018-0000 26-05-103-018-0000 26-05-103-018-0000 26-06-219-007-0000 26-06-219-008-0000 26-06-219-008-0000 26-06-219-008-0000 26-06-219-008-0000 26-06-219-008-0000 26-06-219-008-0000 26-06-219-018-0000 26-06-219-018-0000 26-06-219-018-0000 26-06-219-018-0000 26-06-219-018-0000 26-06-219-018-0000 26-06-219-018-0000 26-06-219-018-0000 26-06-219-018-0000 26-06-219-018-0000 26-06-219-018-0000 26-06-219-018-0000 26-06-113-029-0000 26-06-113-029-0000 21-32-205-018-0000 21-32-205-018-0000 21-31-205-018-0000 21-31-31-31-31-31-30000 21-31-31-31-31-31-30000 21-31-31-31-31-30000 21-31-31-31-31-30000 21-31-31-31-31-30000 21-31-31-31-31-300000 25-06-411-017-0000 25-06-411-017-0000 25-06-411-017-0000 25-06-411-017-0000 25-06-411-017-00000 25-06-411-017-00000 25-06-411-017-00000 25-06-411-017-00000 25-06-411-017-00000 25-06-411-017-00000 25-06-411-017-00000 25-06-411-017-00000 25-06-411-017-00000 25-06-411-017-00000 25-06-411-017-00000 25-06-411-017-00000 | 10037 S COMMERCIAL AVE 3329 E 91ST ST 2818 E 87TH ST 2818 E 87TH ST 2818 E 87TH ST 9004 S BALTIMORE AVE 9114 S BALTIMORE AVE 9036 S BALTIMORE AVE 9036 S BALTIMORE AVE 9036 S BALTIMORE AVE 8828 S BUFFALO AVE 3300 E 91ST ST 3310 E 91ST ST 3320 E 99TH ST 8835 S BUFFALO AVE 8837 S BUFFALO AVE 8929 S BALTIMORE AVE 8931 S BALTIMORE AVE 8936 S BURLEY AVE 8936 S BURLEY AVE 8942 S BURLEY AVE 8942 S BURLEY AVE 8942 S BURLEY AVE 8943 S BURLEY AVE 1312 E 92ND ST 8901 S MACKINAW AVE 3337 S BURLEY AVE 12637 S COMMERCIAL AVE 8343 S BUFFALO AVE 12637 S COMMERCIAL AVE 8443 S BUFFALO AVE 1366 S BALTIMORE AVE 8403 S BURLEY AVE 12637 S COMMERCIAL AVE 8434 S BUFFALO AVE 1308 E 92ND ST 9216 S BURLEY AVE 9308 E 92ND ST 9216 S BURLEY AVE 9308 E 93RD ST 9308 E 93RD ST 10730 S TORRENCE AVE 9355 S BALTIMORE AVE 9355 S BALTIMORE AVE | Owned by City Ow | | RS-2 RS-2 RS-2 RS-2 RT-4 RT-3.5 RS-3 RS-2 RS-2 RT-4 RT-3.5 RT-3.5 RT-3.5 RT-4 RT-4 RT-4 RT-4 RT-4 RT-4 RT-4 RT-4 | 10 SOUTH CHICAGO | Verified Verified Partially Verified Unverified | 7/9/2002 - 8/16/1972 |
| 26-07-161-016-0000 26-05-113-011-0000 21-31-422-038-0000 21-31-422-038-0000 26-06-225-017-0000 26-06-225-017-0000 26-06-225-024-0000 26-05-102-034-0000 26-05-102-034-0000 26-05-103-032-0000 26-05-103-031-0000 26-05-103-014-0000 26-05-103-014-0000 26-05-103-014-0000 26-05-103-015-0000 26-05-103-015-0000 26-06-219-00000 26-06-219-0000 26-06-219-0000 26-06-219-0000 26-06-219-0000 26-06-219-0000 26-06-219-0000 26-06-219-0000 26-06-219-0000 26-06-220-031-0000 26-06-220-031-0000 26-06-220-031-0000 26-05-113-029-0000 26-05-113-029-0000 26-05-113-029-0000 26-05-113-029-0000 26-05-113-029-0000 26-06-113-010-0000 21-32-201-010-0000 21-31-201-010-0000 21-31-201-010-0000 21-31-210-010-0000 21-31-31-010-0000 21-31-31-31-010-0000 21-31-31-31-010-0000 21-31-31-31-010-0000 21-31-31-31-010-0000 21-31-31-31-010-0000 21-31-31-31-010-0000 21-31-31-31-010-0000 21-31-31-31-010-0000 21-31-31-31-010-0000 21-31-31-31-010-0000 21-31-31-31-010-0000 21-31-31-31-010-0000 21-31-31-31-010-0000 21-31-31-31-010-0000 21-31-31-31-010-0000 21-31-31-31-010-0000 21-31-31-31-010-0000 21-31-31-31-010-0000 21-31-31-31-010-0000 21-31-31-31-010-0000 21-31-31-31-010-0000 | 10037 S COMMERCIAL AVE 3329 E 91ST ST 2818 E 87TH ST 2818 E 87TH ST 9004 S BALTIMORE AVE 9114 S BALTIMORE AVE 9036 S BALTIMORE AVE 9036 S BALTIMORE AVE 8828 S BUFFALO AVE 9016 S BUFFALO AVE 3300 E 91ST ST 3310 E 91ST ST 3310 E 91ST ST 33240 E 89TH ST 8835 S BUFFALO AVE 8843 S BUFFALO AVE 8843 S BUFFALO AVE 8843 S BUFFALO AVE 8843 S BUFFALO AVE 8857 S BUFFALO AVE 8857 S BUFFALO AVE 8857 S BUFFALO AVE 8931 S BALTIMORE AVE 8931 S BALTIMORE AVE 8931 S BALTIMORE AVE 8931 S BANDON AVE 8906 S BURLEY AVE 8942 S BURLEY AVE 9316 S MACKINAW AVE 3375 S BURLEY AVE 1364 S MACKINAW AVE 3375 S BURLEY AVE 8343 S BUFFALO AVE 8345 S BURLEY AVE 9208 S BURLEY AVE 9208 S BURLEY AVE 9218 S BURLEY AVE 9218 S BURLEY AVE 9238 S BURLEY AVE 9238 S BURLEY AVE | Owned by City | | RS-2 RS-2 RS-2 RS-2 RT-4 B3-2 RT-4 RT-3.5 RT-3.5 RT-3.5 RT-3.5 RT-3.5 RT-4 RT-4 RT-4 RT-4 RT-4 RT-4 RT-4 RT-4 | 10 SOUTH CHICAGO | Verified Verified Partially Verified Unverified | 7/9/2002 - 8/16/1972 |
| 26-07-161-016-0000 26-05-113-011-0000 21-31-422-038-0000 21-31-422-038-0000 26-06-225-012-0000 26-06-225-017-0000 26-06-225-024-0000 26-05-102-034-0000 26-05-102-034-0000 26-05-109-032-0000 26-05-109-032-0000 26-05-103-015-0000 26-05-103-015-0000 26-05-103-015-0000 26-05-103-015-0000 26-05-103-015-0000 26-06-219-016-0000 26-06-219-016-0000 26-06-219-016-0000 26-06-219-016-0000 26-06-219-016-0000 26-06-219-016-0000 26-06-219-016-0000 26-06-219-016-0000 26-05-113-023-0000 26-05-113-023-0000 26-05-113-023-0000 26-05-113-023-0000 26-05-113-023-0000 26-06-20-038-0000 26-06-20-038-0000 26-06-219-016-0000 26-06-219-016-0000 26-06-219-016-0000 26-06-219-016-0000 26-06-113-022-0000 21-32-205-016-0000 26-06-413-022-0000 21-32-205-002-0000 21-32-205-002-0000 21-31-206-0010-0000 26-06-413-022-0000 26-06-413-022-0000 26-06-413-022-0000 26-06-413-022-0000 26-06-419-011-0000 26-30-307-044-0000 26-36-31-101-00000 26-36-31-101-00000 26-36-31-101-00000 26-36-31-307-0400000 26-36-31-307-0400000 26-36-31-31-90-00000 26-36-31-31-90-00000 26-36-31-31-90-00000 26-36-31-307-040-00000 26-36-31-308-00000 26-36-31-308-00000 26-36-31-308-00000 26-36-31-308-00000 26-36-31-308-00000 26-36-31-308-00000 26-36-31-308-00000 26-36-31-308-00000 26-36-31-308-00000 26-36-31-308-00000 26-36-31-308-00000 26-36-31-308-00000 26-36-31-308-00000 26-36-31-308-000000 26-36-31-308-00000 26-36-31-308-00000 26-36-31-308-00000 26-36-31-308-00000 26-36-31-308-00000 26-36-31-308-00000 26-36-31-308-00000 26-36-31-308-00000 26-36-31-308-00000 26-36-31-308-0000000 26-36-31-308-000000 26-36-31-308-00000000000000000000000000000000 | 10037 S COMMERCIAL AVE 3329 E 91ST ST 2818 E 87TH ST 2818 E 87TH ST 9004 S BALTIMORE AVE 9114 S BALTIMORE AVE 9036 S BALTIMORE AVE 9036 S BUFFALO AVE 9036 S BUFFALO AVE 3300 E 91ST ST 3310 E 91ST ST 3310 E 91ST ST 3310 E 91ST ST 33240 E 89TH ST 8835 S BUFFALO AVE 8843 S BUFFALO AVE 8857 S BUFFALO AVE 8857 S BUFFALO AVE 8939 S BRADDON AVE 8993 S BRADDON AVE 8996 S BURLEY AVE 9936 S BURLEY AVE 9136 S MACKINAW AVE 3312 E 92ND ST 9901 S MACKINAW AVE 3357 S BURLEY AVE 12637 S COMMERCIAL AVE 8434 S BUFFALO AVE 8403 S BURLEY AVE 13464 S BALTIMORE AVE 8403 S BURLEY AVE 13465 S BALTIMORE AVE 8335 S BURLEY AVE 13465 S BALTIMORE AVE 9336 S BRANDON AVE 1355 S BALTIMORE AVE 9336 S BRANDON AVE 12601 S COMMERCIAL AVE 9355 S BALTIMORE AVE 9362 S BRANDON AVE 12601 S COMMERCIAL AVE 9118 S BUFFALO AVE | Owned by City Ow | | RS-2 RS-2 RS-2 RT-4 RT-3.5 RS-3 RS-2 RS-2 RT-4 RT-3.5 RT-3.5 RT-3.5 RT-3.5 RT-4 RT-4 RT-4 RT-4 RT-4 RT-4 RT-4 RT-4 | 10 SOUTH CHICAGO | Verified Verified Verified Partially Verified Unverified | 7/9/2002 - 8/16/1972 |
| 26-07-161-016-0000 26-05-113-011-0000 21-31-422-038-0000 21-31-422-038-0000 26-06-225-017-0000 26-06-225-017-0000 26-06-225-024-0000 26-05-102-034-0000 26-05-102-034-0000 26-05-103-032-0000 26-05-103-031-0000 26-05-103-014-0000 26-05-103-014-0000 26-05-103-014-0000 26-05-103-015-0000 26-05-103-015-0000 26-06-219-00000 26-06-219-0000 26-06-219-0000 26-06-219-0000 26-06-219-0000 26-06-219-0000 26-06-219-0000 26-06-219-0000 26-06-219-0000 26-06-220-031-0000 26-06-220-031-0000 26-06-220-031-0000 26-05-113-029-0000 26-05-113-029-0000 26-05-113-029-0000 26-05-113-029-0000 26-05-113-029-0000 26-06-113-010-0000 21-32-201-010-0000 21-31-201-010-0000 21-31-201-010-0000 21-31-210-010-0000 21-31-31-010-0000 21-31-31-31-010-0000 21-31-31-31-010-0000 21-31-31-31-010-0000 21-31-31-31-010-0000 21-31-31-31-010-0000 21-31-31-31-010-0000 21-31-31-31-010-0000 21-31-31-31-010-0000 21-31-31-31-010-0000 21-31-31-31-010-0000 21-31-31-31-010-0000 21-31-31-31-010-0000 21-31-31-31-010-0000 21-31-31-31-010-0000 21-31-31-31-010-0000 21-31-31-31-010-0000 21-31-31-31-010-0000 21-31-31-31-010-0000 21-31-31-31-010-0000 21-31-31-31-010-0000 21-31-31-31-010-0000 | 10037 S COMMERCIAL AVE 3329 E 91ST ST 2818 E 87TH ST 2818 E 87TH ST 9004 S BALTIMORE AVE 9114 S BALTIMORE AVE 9036 S BALTIMORE AVE 9036 S BALTIMORE AVE 8828 S BUFFALO AVE 9016 S BUFFALO AVE 3300 E 91ST ST 3310 E 91ST ST 3310 E 91ST ST 33240 E 89TH ST 8835 S BUFFALO AVE 8843 S BUFFALO AVE 8843 S BUFFALO AVE 8843 S BUFFALO AVE 8843 S BUFFALO AVE 8857 S BUFFALO AVE 8857 S BUFFALO AVE 8857 S BUFFALO AVE 8931 S BALTIMORE AVE 8931 S BALTIMORE AVE 8931 S BALTIMORE AVE 8931 S BANDON AVE 8906 S BURLEY AVE 8942 S BURLEY AVE 9316 S MACKINAW AVE 3375 S BURLEY AVE 1364 S MACKINAW AVE 3375 S BURLEY AVE 8343 S BUFFALO AVE 8345 S BURLEY AVE 9208 S BURLEY AVE 9208 S BURLEY AVE 9218 S BURLEY AVE 9218 S BURLEY AVE 9238 S BURLEY AVE 9238 S BURLEY AVE | Owned by City | | RS-2 RS-2 RS-2 RS-2 RT-4 B3-2 RT-4 RT-3.5 RT-3.5 RT-3.5 RT-3.5 RT-3.5 RT-4 RT-4 RT-4 RT-4 RT-4 RT-4 RT-4 RT-4 | 10 SOUTH CHICAGO | Verified Verified Partially Verified Unverified | 7/9/2002 - 8/16/1972 |
| 26-07-161-016-0000 26-05-113-011-0000 21-31-422-038-0000 21-31-422-038-0000 26-06-225-012-0000 26-06-225-017-0000 26-06-225-017-0000 26-06-102-034-0000 26-05-102-034-0000 26-05-109-032-0000 26-05-109-032-0000 26-05-103-015-0000 26-05-103-015-0000 26-05-103-015-0000 26-05-103-015-0000 26-06-219-007-0000 26-06-219-007-0000 26-06-219-007-0000 26-06-219-007-0000 26-06-219-007-0000 26-06-219-007-0000 26-06-219-007-0000 26-06-219-007-0000 26-06-219-007-0000 26-06-219-007-0000 26-06-219-007-0000 26-06-219-007-0000 26-06-219-007-0000 26-06-219-007-0000 26-06-219-007-0000 26-06-219-007-0000 26-06-219-007-0000 26-06-31-307-0000 26-06-31-307-0000 21-32-205-037-0000 21-32-205-037-0000 21-31-205-037-0000 21-31-205-037-0000 25-06-413-027-0000 25-06-413-027-0000 25-06-413-027-0000 25-06-413-027-0000 26-06-419-011-0000 26-06-419-007-0000 21-31-427-038-0000 25-06-419-007-0000 26-06-419-007-0000 26-06-419-007-0000 26-06-419-007-0000 26-06-419-007-0000 26-06-419-007-0000 26-06-419-007-0000 26-06-419-007-0000 26-06-419-007-0000 26-06-419-007-0000 26-06-419-007-0000 26-06-419-007-0000 21-31-427-038-0000 21-31-427-038-0000 21-31-408-047-0000 | 10037 S COMMERCIAL AVE 3329 E 91ST ST 2818 E 87TH ST 2818 E 87TH ST 2818 E 87TH ST 9004 S BALTIMORE AVE 9014 S BALTIMORE AVE 9036 S BUFFALO AVE 9300 E 91ST ST 3240 E 89TH ST 8835 S BUFFALO AVE 8837 S BUFFALO AVE 8931 S BALTIMORE AVE 8931 S BALTIMORE AVE 8931 S BALTIMORE AVE 8939 S BRANDON AVE 8936 S BURLEY AVE 9340 S BURLEY AVE 9355 S BALTIMORE AVE 8343 S BUFFALO AVE 8343 S BUFFALO AVE 8343 S BUFFALO AVE 8343 S BUFFALO AVE 8345 S BURLEY AVE 9136 S MACKINAW AVE 8357 S BURLEY AVE 9136 S BURLEY AVE 9103 S BURLEY AVE | Owned by City Ow | | RS-2 RS-2 RS-2 RT-4 RT-3.5 RS-3 RS-2 RT-4 RT-3.5 RT-3.5 RT-3.5 RT-3.5 RT-3.5 RT-3.5 RT-4 RT-4 RT-4 RT-4 RT-4 RT-4 RT-4 RT-4 | 10 SOUTH CHICAGO | Verified Verified Partially Verified Unverified | 7/9/2002 - 8/16/1972 |
| 26-07-161-016-0000 26-05-113-011-0000 21-31-422-038-0000 21-31-422-038-0000 26-06-225-017-0000 26-06-225-017-0000 26-06-225-024-0000 26-05-102-034-0000 26-05-102-034-0000 26-05-103-031-0000 26-05-103-031-0000 26-05-103-015-0000 26-05-103-015-0000 26-05-103-015-0000 26-05-103-015-0000 26-05-103-015-0000 26-05-103-015-0000 26-06-219-016-0000 26-06-219-016-0000 26-06-219-016-0000 26-06-220-031-0000 26-05-113-037-0000 26-05-113-037-0000 26-05-113-037-0000 26-05-113-037-0000 26-05-113-037-0000 26-05-113-037-0000 26-05-113-037-0000 26-05-113-037-0000 26-05-113-037-0000 26-05-113-037-0000 26-05-113-037-0000 26-06-0413-011-035-0000 26-06-0413-011-035-0000 25-06-0413-011-035-0000 25-06-0413-011-0000 21-31-205-035-0000 21-31-205-035-0000 21-31-205-035-0000 21-31-205-035-0000 21-31-205-035-0000 21-31-205-035-0000 21-31-205-035-0000 21-31-205-035-0000 21-31-1408-035-0000 21-31-1408-035-0000 21-31-1408-035-0000 21-31-1408-037-0000 21-31-1408-037-0000 21-31-1408-037-0000 21-31-1408-037-0000 21-31-1408-037-0000 21-31-1408-037-0000 21-31-1408-037-0000 | 10037 S COMMERCIAL AVE 3329 E 91ST ST 2818 E 87TH ST 2818 E 87TH ST 9004 S BALTIMORE AVE 9114 S BALTIMORE AVE 9114 S BALTIMORE AVE 9036 S BALTIMORE AVE 8828 S BUFFALO AVE 9036 S BUFFALO AVE 3300 E 91ST ST 3310 E 91ST ST 3310 E 91ST ST 3310 E 91ST ST 3240 E 89TH ST 8835 S BUFFALO AVE 8843 S BUFFALO AVE 8843 S BUFFALO AVE 8843 S BUFFALO AVE 8843 S BUFFALO AVE 8857 S BUFFALO AVE 8857 S BUFFALO AVE 8931 S BALTIMORE AVE 8931 S BALTIMORE AVE 8931 S BALTIMORE AVE 8939 S BRANDON AVE 8906 S BURLEY AVE 8936 S BURLEY AVE 9362 S BURLEY AVE 9362 S BURLEY AVE 9364 S BURLEY AVE 9363 S BURLEY AVE 9364 S BURLEY AVE 9364 S BURLEY AVE 9364 S BURLEY AVE 9365 S BURLEY AVE 9368 S BUFFALO AVE 8343 S BURLEY AVE 9238 S BURLEY AVE 9238 S BURLEY AVE 9238 S BURLEY AVE 9365 S BURLEY AVE 9365 S BURLEY AVE 9362 S BURLEY AVE 9362 S BURLEY AVE 9362 S BURLEY AVE 9363 S BURLEY AVE 9363 S BURLEY AVE 9363 S BURLEY AVE 9362 S BURFALO AVE 8405 S BURFALO AVE 8405 S BURFALO AVE | Owned by City Ow | | RS-2 RS-2 RS-2 RT-4 B3-2 RT-4 B1-5 RT-3 RS-2 RT-3 RS-2 RT-4 RT-3 RT-4 RT-4 RT-4 RT-4 RT-4 RT-4 RT-4 RT-4 | 10 SOUTH CHICAGO | Verified Verified Partially Verified Unverified | 7/9/2002 - 8/16/1972 |
| 26-07-161-016-0000 26-05-113-011-0000 21-31-422-038-0000 21-31-422-038-0000 21-31-422-038-0000 26-06-225-012-0000 26-06-225-012-0000 26-05-102-034-0000 26-05-102-034-0000 26-05-109-032-0000 26-05-109-032-0000 26-05-103-015-0000 26-05-103-015-0000 26-05-103-015-0000 26-05-103-015-0000 26-05-103-015-0000 26-06-219-016-0000 26-06-219-016-0000 26-06-219-016-0000 26-06-219-016-0000 26-06-219-016-0000 26-06-219-016-0000 26-06-219-016-0000 26-06-219-016-0000 26-05-113-023-0000 26-05-113-023-0000 26-05-113-023-0000 26-05-113-023-0000 26-05-113-023-0000 26-05-113-023-0000 26-05-113-023-0000 26-05-113-023-0000 26-06-113-023-0000 26-06-113-023-0000 26-06-113-023-0000 26-06-113-023-0000 26-06-113-023-0000 26-06-113-023-0000 21-31-205-002-0000 21-31-205-002-0000 21-31-31-31-308-0000 26-06-413-022-0000 26-06-413-022-0000 26-06-413-023-0000 26-06-413-023-0000 26-06-413-023-0000 26-06-413-023-0000 26-06-413-023-0000 26-06-413-023-0000 26-06-413-023-0000 26-06-413-023-0000 21-31-408-037-0000 21-31-408-037-0000 21-31-408-037-0000 21-31-408-037-0000 21-31-408-037-0000 21-31-408-037-0000 21-31-408-037-0000 21-31-408-037-0000 21-31-408-037-0000 21-31-408-037-0000 21-31-408-037-0000 21-31-255-038-0000 | 10037 S COMMERCIAL AVE 3329 E 91ST ST 2818 E 87TH ST 2818 E 87TH ST 9004 S BALTIMORE AVE 9114 S BALTIMORE AVE 9114 S BALTIMORE AVE 9036 S BALTIMORE AVE 8828 S BUFFALO AVE 9300 E 91ST ST 3310 E 91ST ST 3310 E 91ST ST 3310 E 91ST ST 33240 E 99TH ST 8835 S BUFFALO AVE 8843 S BUFFALO AVE 8857 S BUFFALO AVE 8857 S BUFFALO AVE 8939 S BRADDON AVE 8995 S BALTIMORE AVE 8939 S BRADDON AVE 8906 S BURLEY AVE 9936 S BURLEY AVE 9136 S MACKINAW AVE 3312 E 92ND ST 9901 S MACKINAW AVE 3357 S BURLEY AVE 13464 S BALTIMORE AVE 8403 S BURLEY AVE 13465 S BALTIMORE AVE 8403 S BURLEY AVE 13465 S BALTIMORE AVE 8335 S BURLEY AVE 13465 S BALTIMORE AVE 8336 S BRANDON AVE 1355 S BALTIMORE AVE 9336 S BRANDON AVE 12501 S COMMERCIAL AVE 9315 S BALTIMORE AVE 9325 S BALTIMORE AVE 9335 S BALTIMORE AVE 9335 S BALTIMORE AVE 9335 S BALTIMORE AVE 9345 S BARER AVE 8415 S BAKER AVE 8415 S BAKER AVE 9011 S BURLEY AVE | Owned by City Ow | | RS-2 RS-2 RS-2 RT-4 RT-3.5 RS-3 RS-2 RS-2 RS-2 RT-4 RT-3.5 RT-3.5 RT-3.5 RT-4 RT-4 RT-4 RT-4 RT-4 RT-4 RT-4 RT-4 | 10 SOUTH CHICAGO | Verified Verified Verified Verified Verified Unverified | 7/9/2002 - 8/16/1972 |
| 26-07-161-016-0000 26-05-113-011-0000 21-31-422-038-0000 21-31-422-038-0000 21-31-422-038-0000 25-06-225-012-0000 26-06-225-012-0000 26-05-102-034-0000 26-05-102-034-0000 26-05-109-032-0000 26-05-109-032-0000 26-05-103-015-0000 26-05-103-015-0000 26-05-103-015-0000 26-05-103-015-0000 26-06-119-007-0000 26-06-119-007-0000 26-06-119-007-0000 26-06-119-007-0000 26-06-119-007-0000 26-06-119-007-0000 26-06-119-007-0000 26-06-119-007-0000 26-06-119-007-0000 26-06-119-007-0000 26-06-119-007-0000 26-06-119-007-0000 26-06-119-007-0000 26-06-119-007-0000 26-06-119-007-0000 26-06-119-007-0000 26-06-119-007-0000 26-06-119-007-0000 26-06-119-007-0000 26-06-119-007-0000 21-32-205-007-0000 21-32-205-007-0000 21-31-205-007-0000 21-31-205-007-0000 21-31-205-007-0000 21-31-205-007-0000 21-31-205-007-0000 21-31-1408-007-0000 26-06-411-007-0000 26-06-411-007-0000 26-06-411-007-0000 26-06-411-007-0000 26-06-111-00000 26-06-111-00000 26-06-111-00000 26-06-111-00000 26-06-111-00000 26-06-111-00000 26-06-111-00000 26-06-111-00000 26-06-111-00000 26-06-111-00000 26-06-111-00000 26-06-111-00000 26-06-111-00000 26-06-111-00000 26-06-111-00000 26-06-111-00000 26-06-111-00000 26-06-111-00000 26-06-111-00000 26-06-111-000000 26-06-111-00000 26-06-111-00000 26-06-111-00000 26-06-111-00000 | 10037 S COMMERCIAL AVE 3329 E 91ST ST 2818 E 87TH ST 2818 E 87TH ST 9004 S BALTIMORE AVE 9114 S BALTIMORE AVE 9114 S BALTIMORE AVE 9036 S BALTIMORE AVE 8828 S BUFFALO AVE 9036 S BUFFALO AVE 3300 E 91ST ST 3310 E 91ST ST 3310 E 91ST ST 33240 E 99TH ST 8835 S BUFFALO AVE 8837 S BUFFALO AVE 8939 S BRANDON AVE 8939 S BRANDON AVE 8939 S BRANDON AVE 8906 S BURLEY AVE 9936 S BURLEY AVE 9316 S MACKINAW AVE 3312 E 92ND ST 9901 S MACKINAW AVE 8337 S BURLEY AVE 13464 S BALTIMORE AVE 8403 S BUFFALO AVE 13464 S BALTIMORE AVE 8403 S BUFFALO AVE 13464 S BALTIMORE AVE 8403 S BUFFALO AVE 1308 E 93ND ST 9216 S BURLEY AVE 9238 S BURLEY AVE 9238 S BURLEY AVE 9238 S BURLEY AVE 9238 S BURLEY AVE 9335 S BALTIMORE AVE 8308 E 87TH ST 10730 S TORRENCE AVE 9335 S BALTIMORE AVE 9355 S BALTIMORE AVE 9318 S BUFFALO AVE 8415 S BAKER AVE 9415 S BURLEY AVE | Owned by City Ow | | RS-2 RS-2 RS-2 RT-4 RT-3.5 RS-3 RS-2 RS-2 RS-2 RT-4 RT-3.5 RT-3.5 RT-3.5 RT-4 RT-4 RT-4 RT-4 RT-4 RT-4 RT-4 RT-4 | 10 SOUTH CHICAGO | Verified Verified Verified Verified Partially Verified Unverified | 7/9/2002 - 8/16/1972 |
| 26-07-161-016-0000 26-05-113-011-0000 21-31-422-038-0000 21-31-422-038-0000 26-06-225-017-0000 26-06-225-017-0000 26-06-225-024-0000 26-05-102-034-0000 26-05-109-032-0000 26-05-109-032-0000 26-05-109-032-0000 26-05-109-032-0000 26-05-103-015-0000 26-05-103-015-0000 26-05-103-015-0000 26-05-103-015-0000 26-05-103-015-0000 26-05-103-015-0000 26-06-219-015-0000 26-06-219-015-0000 26-06-219-015-0000 26-06-219-015-0000 26-06-219-015-0000 26-06-219-015-0000 26-05-113-023-0000 26-05-113-023-0000 26-05-113-023-0000 26-05-113-023-0000 26-05-113-029-0000 26-05-113-029-0000 26-05-113-029-0000 26-05-113-029-0000 26-05-113-029-0000 26-05-113-037-0000 26-05-113-037-0000 26-05-113-037-0000 26-06-0413-011-0000 21-32-205-015-0000 21-32-205-015-0000 21-31-32-05-037-00000 26-06-411-0135-0000 26-06-411-0135-0000 25-06-411-0135-0000 25-06-411-0135-0000 25-06-411-0135-0000 21-31-1408-040-0000 26-06-4119-017-00000 21-31-1408-040-0000 21-31-1408-040-0000 21-31-1408-040-0000 21-31-1408-040-0000 21-31-1408-040-0000 21-31-1408-040-0000 21-31-1408-040-0000 21-31-1408-040-0000 21-31-1408-040-0000 21-31-1408-040-0000 21-31-1408-040-0000 21-31-1408-040-0000 21-31-1408-040-0000 21-31-1408-040-0000 21-31-1408-040-0000 21-31-1408-040-0000 21-31-1408-040-0000 21-31-1408-040-0000 21-31-1408-040-0000 21-31-1408-040-0000 21-31-1408-040-0000 21-31-1408-040-0000 21-31-1408-040-0000 21-31-1408-040-0000 21-31-1408-040-0000 21-31-1408-040-0000 21-31-1408-040-0000 21-31-1408-040-0000 21-31-1408-040-0000 21-31-1408-040-0000 21-31-1408-040-0000 21-31-1408-040-0000 21-31-1408-040-0000 21-31-1408-040-0000 | 10037 S COMMERCIAL AVE 3329 E 91ST ST 2818 E 87TH ST 2818 E 87TH ST 9004 S BALTIMORE AVE 9114 S BALTIMORE AVE 9114 S BALTIMORE AVE 9036 S BALTIMORE AVE 8828 S BUFFALO AVE 9036 S BALTIMORE AVE 8320 E 91ST ST 3310 E 91ST ST 3310 E 91ST ST 3310 E 91ST ST 3310 E 91ST ST 3240 E 89TH ST 8835 S BUFFALO AVE 8843 S BUFFALO AVE 8843 S BUFFALO AVE 8843 S BUFFALO AVE 8857 S BUFFALO AVE 8857 S BUFFALO AVE 8857 S BUFFALO AVE 8857 S BUFFALO AVE 8931 S BALTIMORE AVE 8931 S BALTIMORE AVE 8939 S BRANDON AVE 906 S BURLEY AVE 906 S BURLEY AVE 9362 S BURLEY AVE 9362 S BURLEY AVE 9362 S BURLEY AVE 9363 S BURLEY AVE 9364 S BURLEY AVE 9364 S BURLEY AVE 9365 S BURLEY AVE 9365 S BURLEY AVE 9365 S BUFFALO AVE 1364 S BALTIMORE AVE 8367 S BURLEY AVE 9365 S BUFFALO AVE 1364 S BALTIMORE AVE 8363 S BUFFALO AVE 1364 S BALTIMORE AVE 8363 S BUFFALO AVE 1364 S BALTIMORE AVE 8403 S BURLEY AVE 9268 S BURLEY AVE 9268 S BURLEY AVE 9268 S BURLEY AVE 9268 S BURLEY AVE 9365 S BALTIMORE AVE 9360 S BARER AVE 9311 S BURLEY AVE 9313 S BURLEY AVE | Owned by City | | RS-2 RS-2 RS-2 RT-4 RT-4 RT-3.5 RS-2 RS-2 RT-4 RT-3.5 RT-3.5 RT-3.5 RT-3.5 RT-4 RT-4 RT-4 RT-4 RT-4 RS-2 RS-2 RT-4 RS-2 RT-4 RS-2 RT-4 RS-2 RT-4 RS-2 RT-4 RS-2 RT-4 RS-2 RT-4 RS-2 RT-4 RS-2 RT-4 RS-2 RT-4 RS-2 RT-4 RS-2 RT-4 RS-2 RT-4 RS-2 RT-4 RS-2 RT-4 RS-2 RT-4 RS-2 RT-4 RS-2 RT-4 RS-2 RT-4 RS-2 RT-4 RS-2 RT-4 RS-2 RT-4 RS-2 RT-4 RS-2 RT-4 RS-2 RT-4 RS-2 RT-4 RS-2 RT-4 RS-2 RT-4 RS-2 RT-4 RS-2 RT-4 RS-2 RT-4 RT-4 RS-2 RT-4 RS-2 RT-4 RS-2 RT-4 RT-4 RT-4 RT-4 RT-4 RS-2 RT-4 RT-4 RT-4 RT-4 RT-4 RT-4 RT-4 RT-4 | 10 SOUTH CHICAGO | Verified Verified Partially Verified Unverified | 7/9/2002 - 8/16/1972 |

| 26 05 400 024 0000 | 2244 5 0467 67 | Ownered by City | 00.0 | 40. COUTH CHICAGO | Harris of Const. | |
|------------------------------------------------------------------------------------------------------------------------------------------------------------------------------------------------------------------------------------------------------------------------------------------------------------------------------------------------------------------------------------------------------------------------------------------------------------------------------------------------------------------------------------------------------------------------------------------------------------------------------------------------------------------------------------------------------------------------------------------------------------------------------------------------------------------------------------------------------------------------------------------------------------------------------------------------------------------------------------------------------------------------------------------------------------------------------------------------------------------------------------------------------------------------------------------------------------------------------------------------------------------------------------------------------------------------------------------------------------------------------------------------------------------------------------------------------------------------------------------------------------------------------------------------------------------------------------------------------------------------------------------------------------------------------------------------------------------------------------------------------------------------------------------------------------------------------------------|----------------------------------------------------------------------------------------------------------------------------------------------------------------------------------------------------------------------------------------------------------------------------------------------------------------------------------------------------------------------------------------------------------------------------------------------------------------------------------------------------------------------------------------------------------------------------------------------------------------------------------------------------------------------------------------------------------------------------------------------------------------------------------------------------------------------------------------------------------------------------------------------------------------------------------------------------------------------------------------------------------------------------------------------------------------------------------------------------------------------------------------------------------|--------------------------------------------------------------------------------------------------------------------------------------------------------------------------------------------------------------------------------------------------------------------------------------------------------------------------------------------------------------------------------------------------------------------------------------------------------------------------------------------------------------------------------------------------------------------------------------------------------------------------------------------------------------------------------------------------------------------------------------------------------------------------------------------------------------------------------------------------------------------------------------------------------------------------------------------------------------------------------------------------------------------------------------------------------------------------------------------------------------------------------------------------------------------------------------------------------------------------------------------------------------------------------------------------------------------------------------------------------------------------------------------------------------------------------------------------------------------------------------------------------------------------------------------------------------------------------------------------------------------------------------------------------------------------------------------------------------------------------------------------------------------------------------------------------------------------------------------------------------------------------------------------------------------------------------------------------------------------------------------------------------------------------------------------------------------------------------------------------------------------------|-----------------------------------------------------------------------------------------------------------------------------------------------------------------------------------------------------------------------------------------------------------------------------------------------------------------------------------------------------------------------------------------------------------------------------------------------------------------------------------------------------------------------------------------------------------------------------------------------------------------------------------------------------------------------------------------------------------------------------------------------------------------------------------------------------------------------------------------------------------------------------------------------------------------------------------------------------------------------------------------------------------------------------------------------------------------------------------------------------------------------------------------------------------------------------------------------------------------------------------------------------------------------------------------------------------------------------------------------------------------------------------------------------------------------------------------------------------------------------------------------------------------------------------------------------------------------------------------------------------------------------------------------------------------------------------------------------------------------------------------------------------------------------------------------------------------------------------------------------------------------------------------------------------------------------------------------------------------------------------------------------------------------------------------------------------------------------------------------------------------------------------------------------------------------------------------------------------------------------------------------------------------------------------------------------------------------------------------------------------------------------------------------------------------------------------------------------------------------------------------------------------------------------------------------------------------------------------------------------------------------------------------------------------------------------------------------------------------------------------------------------------------------------------------------------------------------------------------------------------------------------------------------------------------------------------------------------------------------------------------------------------------------------------------------------|----------------------------------------------------------------------------------------------------------------------------------------------------------------------------------------------------------------------------------------------------------------------------------------------------------------------------------------------------------------------------------------------------------------------------------------------------------------------------------------------------------------------------------------------------------------------------------------------------------------------------------------------------------------------------------------------------------------------------------------------------------------------------------------------------------------------------------------------------------------------------------------------------------------------------------------------------------------------------------------------------------------------------------------------------------------------------------------------------------------------------------------------------------------------------------------------------------------------------------------------------------------------------------------------------------------------------------------------------------------------------------------------------------------------------------------------------------------|-----------------------------------------------------------------------------------------------------------------------------------------------------------------------------------------------------------------------------------------------------------------------------------------------------------------------------------------------------------------------------------------------------------------------------------------------------------------------------------------------------------------------------------------------------------------------------------------------------------------------------------------------------------------------------------------------------------------------------------------------------------------------------------------------------------------------------------------------------------------------------------------------|----------------------------------|
| 26-05-109-034-0000 26-05-105-006-0000 | 3314 E 91ST ST 8915 S BUFFALO AVE | Owned by City - Owned by City - | RS-2 RT-3.5 | 10 SOUTH CHICAGO 10 SOUTH CHICAGO | Unverified Unverified | - |
| 26-05-105-000-0000 | 8945 S BUFFALO AVE | Owned by City - Owned by City - | RT-3.5 | 10 SOUTH CHICAGO | Unverified | |
| 26-06-219-003-0000 | 8919 S BALTIMORE AVE | Owned by City - | RT-4 | 10 SOUTH CHICAGO | Unverified | _ |
| 26-06-219-014-0000 | 8947 S BALTIMORE AVE | Owned by City - | RT-4 | 10 SOUTH CHICAGO | Unverified | - |
| 26-05-113-022-0000 | 9116 S MACKINAW AVE | Owned by City - | RS-2 | 10 SOUTH CHICAGO | Unverified | - |
| 26-05-113-033-0000 | 3304 E 92ND ST | Owned by City - | RM-5 | 10 SOUTH CHICAGO | Unverified | - |
| 26-05-113-040-0000 | 3316 E 92ND ST | Owned by City - | RM-5 | 10 SOUTH CHICAGO | Unverified | - |
| 26-06-216-032-0000 | 8932 S COMMERCIAL AVE | Owned by City - | B1-2 | 10 SOUTH CHICAGO | Unverified | - |
| 26-06-218-022-0000 26-06-403-019-0000 | 8904 S BALTIMORE AVE 9116 S HOUSTON AVE | Owned by City - | RT-4 B3-2 | 10 SOUTH CHICAGO 10 SOUTH CHICAGO | Unverified Unverified | - |
| 26-06-405-014-0000 | 3104 E 92ND ST | Owned by City - Owned by City - | C1-2 | 10 SOUTH CHICAGO | Unverified | |
| 21-32-205-018-0000 | 8447 S BURLEY AVE | Owned by City - | RT-4 | 10 SOUTH CHICAGO | Unverified | |
| 21-32-207-021-0000 | 8453 S MACKINAW AVE | Owned by City - | RT-4 | 10 SOUTH CHICAGO | Unverified | |
| 26-06-413-016-0000 | 9229 S BRANDON AVE | Owned by City - | RS-2 | 10 SOUTH CHICAGO | Unverified | - |
| 26-31-409-023-0000 | 13519 S BRANDON AVE | Owned by City - | B3-1 | 10 HEGEWISCH | Unverified | - |
| 21-31-410-042-0000 | 8458 S ESCANABA AVE | Owned by City - | RS-3 | 10 SOUTH CHICAGO | Verified | 6/13/2005 - |
| 21-31-408-039-0000 | 8411 S BAKER AVE | Owned by City - | RT-4A | 10 SOUTH CHICAGO | Unverified | - |
| 21-31-422-041-0000 | 2824 E 87TH ST | Owned by City - | B3-2 | 10 SOUTH CHICAGO | Unverified | - |
| 26-06-220-044-0000 | 8956 S BURLEY AVE | Owned by City - | RS-2 | 10 SOUTH CHICAGO | Unverified | - |
| 26-05-110-033-0000 26-05-101-034-0000 | 3344 E 91ST ST | Owned by City - Owned by City - | RS-2 RS-2 | 10 SOUTH CHICAGO 10 SOUTH CHICAGO | Unverified Unverified | - |
| 26-05-102-024-0000 | 3300 E 88TH ST 8802 S BUFFALO AVE | Owned by City - | RT-3.5 | 10 SOUTH CHICAGO | Unverified | |
| 26-06-202-002-0000 | 8705 S EXCHANGE AVE | Owned by City - | B3-2 | 10 SOUTH CHICAGO | Unverified | - |
| 26-05-102-035-0000 | 8830 S BUFFALO AVE | Owned by City - | RT-3.5 | 10 SOUTH CHICAGO | Unverified | |
| 26-05-109-030-0000 | 3306 E 91ST ST | Owned by City - | RS-2 | 10 SOUTH CHICAGO | Unverified | - |
| 26-05-103-021-0000 | 8851 S BUFFALO AVE | Owned by City - | RT-3.5 | 10 SOUTH CHICAGO | Unverified | |
| 26-06-219-006-0000 | 8925 S BALTIMORE AVE | Owned by City - | RT-4 | 10 SOUTH CHICAGO | Unverified | - |
| 26-06-219-015-0000 | 8951 S BALTIMORE AVE | Owned by City - | RT-4 | 10 SOUTH CHICAGO | Unverified | - |
| 26-06-219-017-0000 | 8959 S BALTIMORE AVE | Owned by City - | RT-4 | 10 SOUTH CHICAGO | Unverified | - |
| 26-06-220-018-0000 | 8945 S BRANDON AVE | Owned by City - | RT-4 | 10 SOUTH CHICAGO | Unverified | - |
| 26-06-220-030-0000 | 8924 S BURLEY AVE | Owned by City - | RS-2 | 10 SOUTH CHICAGO | Unverified | - |
| 26-05-113-036-0000 | 3310 E 92ND ST | Owned by City - | RM-5 | 10 SOUTH CHICAGO | Unverified | - |
| 26-05-114-006-0000 | 9109 S MACKINAW AVE | Owned by City - Owned by City - | RS-2 | 10 SOUTH CHICAGO 10 SOUTH CHICAGO | Unverified Unverified | - |
| 26-05-105-045-0000 26-06-218-031-0000 | 3322 E 90TH ST 8924 S BALTIMORE AVE | Owned by City - Owned by City - | RS-2 RT-4 | 10 SOUTH CHICAGO | Unverified | - |
| 26-05-100-012-0000 | 8735 S BURLEY AVE | Owned by City - | RT-4 | 10 SOUTH CHICAGO | Unverified | |
| 26-18-207-030-0000 | 10714 S GREEN BAY AVE | Owned by City - | RS-2 | 10 EAST SIDE | Unverified | _ |
| 26-18-216-002-0000 | 10903 S BUFFALO AVE | Owned by City - | RS-2 | 10 EAST SIDE | Unverified | _ |
| 21-32-202-007-0000 | 8319 S BUFFALO AVE | Owned by City - | RT-4 | 10 SOUTH CHICAGO | Unverified | |
| 21-32-204-037-0000 | 8434 S BURLEY AVE | Owned by City - | RT-4 | 10 SOUTH CHICAGO | Unverified | - |
| 21-32-204-040-0000 | 8440 S BURLEY AVE | Owned by City - | RT-4 | 10 SOUTH CHICAGO | Unverified | - |
| 26-31-210-002-0000 | 13105 S BRANDON AVE | Owned by City - | RS-3 | 10 HEGEWISCH | Unverified | - |
| 26-06-227-027-0000 | 9028 S BURLEY AVE | Owned by City - | RS-2 | 10 SOUTH CHICAGO | Unverified | - |
| 21-32-205-015-0000 | 8439 S BURLEY AVE | Owned by City - | RT-4 | 10 SOUTH CHICAGO | Unverified | - |
| 26-06-412-030-0000 | 3134 E 93RD ST | Owned by City - | M1-2 | 10 SOUTH CHICAGO | Unverified | - |
| 26-08-121-031-0000 | 10120 S EWING AVE | Owned by City - | B3-1 | 10 EAST SIDE | Unverified | - |
| 21-31-428-003-0000 | 8607 S BALTIMORE AVE | Owned by City - | RS-3 | 10 SOUTH CHICAGO | Unverified | - |
| 21-31-428-004-0000 | 8609 S BALTIMORE AVE | Owned by City - | RS-3 | 10 SOUTH CHICAGO | Unverified | |
| | OF 27 C ECCANIADA AVE | Owned by City | DC 2 | | Varified | 12/12/2016 |
| 21-31-418-014-0000 | 8537 S ESCANABA AVE 9812 S EWING AVE | Owned by City - | RS-3 POS-2 | 10 SOUTH CHICAGO | Verified Unverified | 12/13/2016 - |
| 26-08-102-028-0000 | 9812 S EWING AVE | Owned by City - | POS-2 | 10 SOUTH CHICAGO 10 EAST SIDE | Unverified | - |
| 26-08-102-028-0000 26-06-419-028-0000 | 9812 S EWING AVE 9370 S BRANDON AVE | Owned by City - Owned by City - | POS-2 RS-2 | 10 SOUTH CHICAGO 10 EAST SIDE 10 SOUTH CHICAGO | Unverified Partially Verified | 9/20/1969 - |
| 26-08-102-028-0000 26-06-419-028-0000 26-30-306-029-0000 | 9812 S EWING AVE 9370 S BRANDON AVE 12609 S EXCHANGE AVE | Owned by City - Owned by City - Owned by City - | POS-2 RS-2 RS-2 | 10 SOUTH CHICAGO 10 EAST SIDE 10 SOUTH CHICAGO 10 SOUTH DEERING | Unverified Partially Verified Verified | - |
| 26-08-102-028-0000 26-06-419-028-0000 | 9812 S EWING AVE 9370 S BRANDON AVE | Owned by City - Owned by City - Owned by City - | POS-2 RS-2 | 10 SOUTH CHICAGO 10 EAST SIDE 10 SOUTH CHICAGO | Unverified Partially Verified | 9/20/1969 - 11/30/1999 - |
| 26-08-102-028-0000 26-06-419-028-0000 26-30-306-029-0000 26-05-101-042-0000 | 9812 S EWING AVE 9370 S BRANDON AVE 12609 S EXCHANGE AVE 3320 E 88TH ST | Owned by City - Owned by City - Owned by City - Owned by City - | POS-2 RS-2 RS-2 RS-2 | 10 SOUTH CHICAGO 10 EAST SIDE 10 SOUTH CHICAGO 10 SOUTH DEERING 10 SOUTH CHICAGO | Unverified Partially Verified Verified Partially Verified | 9/20/1969 - 11/30/1999 - |
| 26-08-102-028-0000 26-06-419-028-0000 26-30-306-029-0000 26-05-101-042-0000 21-31-422-037-0000 | 9812 S EWING AVE 9370 S BRANDON AVE 12609 S EXCHANGE AVE 3320 E 88TH ST 2814 E 87TH ST | Owned by City - | POS-2 RS-2 RS-2 RS-2 B3-2 | 10 SOUTH CHICAGO 10 EAST SIDE 10 SOUTH CHICAGO 10 SOUTH DEERING 10 SOUTH CHICAGO 10 SOUTH CHICAGO | Unverified Partially Verified Verified Partially Verified Unverified | 9/20/1969 - 11/30/1999 - |
| 26-08-102-028-0000 26-06-419-028-0000 26-30-306-029-0000 26-05-101-042-0000 21-31-422-037-0000 21-31-422-039-0000 26-31-403-013-0000 26-05-310-018-0000 | 9812 S EWING AVE 9370 S BRANDON AVE 12609 S EXCHANGE AVE 3320 E 887H ST 2814 E 87TH ST 2820 E 87TH ST 13435 S BRANDON AVE 9547 S EWING AVE | Owned by City - | POS-2 RS-2 RS-2 RS-2 B3-2 B3-2 RT-4 C1-2 | 10 SOUTH CHICAGO 10 EAST SIDE 10 SOUTH CHICAGO 10 HEGEWISCH 10 EAST SIDE | Unverified Partially Verified Verified Partially Verified Unverified Unverified Verified Unverified | 9/20/1969 - 11/30/1999 - - |
| 26-08-102-028-0000 26-06-419-028-0000 26-30-306-029-0000 26-05-101-042-0000 21-31-422-037-0000 21-31-422-039-0000 26-31-403-013-0000 26-05-310-018-0000 26-05-108-012-0000 | 9812 S EWING AVE 12609 S EXCHANGE AVE 1320 E 88TH ST 2814 E 87TH ST 2820 E 87TH ST 13435 S BRANDON AVE 9547 S EWING AVE | Owned by City | POS-2 RS-2 RS-2 RS-2 B3-2 B3-2 RT-4 C1-2 RS-3 | 10 SOUTH CHICAGO 10 EAST SIDE 10 SOUTH CHICAGO 10 HEGEWISCH 10 EAST SIDE 10 SOUTH CHICAGO | Unverified Partially Verified Verified Partially Verified Unverified Unverified Verified Unverified Unverified Unverified | 9/20/1969 - 11/30/1999 - - |
| 26-08-102-028-0000 26-06-419-028-0000 26-03-036-029-0000 26-05-101-042-0000 21-31-422-037-0000 21-31-422-039-0000 26-31-403-013-0000 26-05-310-018-0000 26-05-108-012-0000 26-05-110-008-0000 | 9812 S EWING AVE 9370 S BRANDON AVE 12609 S EXCHANGE AVE 3320 E 88TH ST 2814 E 87TH ST 12820 E 87TH ST 13435 S BRANDON AVE 9547 S EWING AVE 9027 S BURLEY AVE | Owned by City | POS-2 RS-2 RS-2 RS-2 B3-2 B3-2 RT-4 C1-2 RS-3 RS-2 | 10 SOUTH CHICAGO 10 EAST SIDE 10 SOUTH CHICAGO 10 HEGEWISCH 10 EAST SIDE 10 SOUTH CHICAGO 10 SOUTH CHICAGO | Unverified Partially Verified Verified Partially Verified Unverified Unverified Verified Unverified Unverified Unverified Unverified Unverified | 9/20/1969 - 11/30/1999 - - |
| 26-08-102-028-0000 26-06-419-028-0000 26-03-03-06-029-0000 26-05-101-042-0000 21-31-422-037-0000 21-31-422-039-0000 26-31-403-013-0000 26-05-310-018-0000 26-05-108-012-0000 26-05-108-012-0000 26-05-101-035-0000 | 9812 S EWING AVE 9370 S BRANDON AVE 12609 S EXCHANGE AVE 3320 E 88TH ST 2814 E 87TH ST 2820 E 87TH ST 13435 S BRANDON AVE 9547 S EWING AVE 9027 S BURLEY AVE 3025 S MACKINAW AVE 3304 E 88TH ST | Owned by City | POS-2 RS-2 RS-2 RS-2 B3-2 B3-2 RT-4 C1-2 RS-3 RS-2 RS-2 | 10 SOUTH CHICAGO 10 EAST SIDE 10 SOUTH CHICAGO 10 HEGEWISCH 10 EAST SIDE 10 SOUTH CHICAGO | Unverified Partially Verified Verified Partially Verified Unverified Unverified Unverified Unverified Unverified Unverified Unverified Unverified Unverified | 9/20/1969 - 11/30/1999 - - |
| 26-08-102-028-0000 26-06-419-028-0000 26-03-306-029-0000 26-05-101-042-0000 21-31-422-037-0000 21-31-422-039-0000 26-31-403-013-0000 26-05-310-018-0000 26-05-110-008-0000 26-05-101-035-0000 26-05-101-035-0000 26-05-101-035-0000 | 9812 S EWING AVE 9370 S BRANDON AVE 12609 S EXCHANGE AVE 3320 E 88TH ST 2814 E 87TH ST 2820 E 87TH ST 13435 S BRANDON AVE 9547 S EWING AVE 9027 S BURLEY AVE 9025 S MACKINAW AVE 3304 E 88TH ST 8845 S BURLEY AVE | Owned by City | POS-2 RS-2 RS-2 RS-2 B3-2 B3-2 RT-4 C1-2 RS-3 RS-2 RS-2 RT-4 | 10 SOUTH CHICAGO 10 EAST SIDE 10 SOUTH CHICAGO 10 HEGEWISCH 10 EAST SIDE 10 SOUTH CHICAGO | Unverified Partially Verified Verified Partially Verified Unverified | 9/20/1969 - 11/30/1999 - - |
| 26-08-102-028-0000 26-06-419-028-0000 26-03-036-029-0000 26-05-101-042-0000 21-31-422-037-0000 21-31-422-039-0000 26-03-1403-013-0000 26-05-310-018-0000 26-05-101-008-0000 26-05-101-035-0000 26-05-102-018-0000 26-05-102-018-0000 | 9812 S EWING AVE 9370 S BRANDON AVE 12609 S EXCHANGE AVE 3320 E 88TH ST 2814 E 87TH ST 12815 S BRANDON AVE 9547 S EWING AVE 9027 S BURLEY AVE 9025 S MACKINAW AVE 3304 E 88TH ST 8845 S BURLEY AVE 8800 S BUFFALO AVE | Owned by City | POS-2 RS-2 RS-2 RS-2 B3-2 B3-2 RT-4 C1-2 RS-3 RS-2 RS-2 RT-4 RT-3.5 | 10 SOUTH CHICAGO 10 EAST SIDE 10 SOUTH CHICAGO 10 HEGEWISCH 10 EAST SIDE 10 SOUTH CHICAGO | Unverified Partially Verified Verified Partially Verified Unverified | 9/20/1969 - 11/30/1999 - - |
| 26-08-102-028-0000 26-06-419-028-0000 26-03-036-029-0000 26-05-101-042-0000 21-31-422-037-0000 21-31-422-039-0000 26-03-101-018-0000 26-05-310-018-0000 26-05-108-012-0000 26-05-101-008-0000 26-05-101-008-0000 26-05-102-018-0000 26-05-102-018-0000 26-05-102-018-0000 26-05-102-018-0000 | 9812 S EWING AVE 9370 S BRANDON AVE 12609 S EXCHANGE AVE 3320 E 88TH ST 2814 E 87TH ST 2820 E 87TH ST 13435 S BRANDON AVE 9547 S EWING AVE 9027 S BURLEY AVE 3304 E 88TH ST 8845 S BURLEY AVE 8805 S BUFFALO AVE | Owned by City | POS-2 RS-2 RS-2 RS-2 B3-2 B3-2 RT-4 C1-2 RS-3 RS-2 RS-2 RT-4 RT-3.5 | 10 SOUTH CHICAGO 10 EAST SIDE 10 SOUTH CHICAGO 10 HEGEWISCH 10 EAST SIDE 10 SOUTH CHICAGO | Unverified Partially Verified Verified Partially Verified Unverified | 9/20/1969 - 11/30/1999 - - |
| 26-08-102-028-0000 26-06-419-028-0000 26-03-036-029-0000 26-05-101-042-0000 21-31-422-037-0000 21-31-422-039-0000 26-03-1403-013-0000 26-05-310-018-0000 26-05-101-008-0000 26-05-101-035-0000 26-05-102-018-0000 26-05-102-018-0000 | 9812 S EWING AVE 9370 S BRANDON AVE 12609 S EXCHANGE AVE 3320 E 88TH ST 2814 E 87TH ST 12815 S BRANDON AVE 9547 S EWING AVE 9027 S BURLEY AVE 9025 S MACKINAW AVE 3304 E 88TH ST 8845 S BURLEY AVE 8800 S BUFFALO AVE | Owned by City | POS-2 RS-2 RS-2 RS-2 B3-2 B3-2 RT-4 C1-2 RS-3 RS-2 RS-2 RT-4 RT-3.5 | 10 SOUTH CHICAGO 10 EAST SIDE 10 SOUTH CHICAGO 10 HEGEWISCH 10 EAST SIDE 10 SOUTH CHICAGO | Unverified Partially Verified Verified Partially Verified Unverified | 9/20/1969 - 11/30/1999 - - |
| 26-08-102-028-0000 26-06-419-028-0000 26-03-306-029-0000 26-05-101-042-0000 21-31-422-037-0000 21-31-422-037-0000 26-05-310-018-0000 26-05-310-018-0000 26-05-108-012-0000 26-05-101-0038-0000 26-05-102-018-0000 26-05-102-018-0000 26-05-102-018-0000 26-05-102-018-0000 26-05-102-033-0000 26-05-102-038-0000 | 9812 S EWING AVE 9370 S BRANDON AVE 12609 S EXCHANGE AVE 3320 E 88TH ST 2814 E 87TH ST 2814 E 87TH ST 13435 S BRANDON AVE 9547 S EWING AVE 9027 S BURLEY AVE 9025 S MACKINAW AVE 3304 E 88TH ST 8845 S BURLEY AVE 8800 S BUFFALO AVE 8824 S BUFFALO AVE 8838 S BUFFALO AVE | Owned by City | POS-2 RS-2 RS-2 RS-2 B3-2 B3-2 RT-4 C1-2 RS-3 RS-2 RS-2 RT-4 RT-3.5 RT-3.5 | 10 SOUTH CHICAGO 10 EAST SIDE 10 SOUTH CHICAGO 10 HEGEWISCH 10 EAST SIDE 10 SOUTH CHICAGO | Unverified Partially Verified Verified Partially Verified Unverified | 9/20/1969 - 11/30/1999 - - |
| 26-08-102-028-0000 26-06-419-028-0000 26-03-036-029-0000 26-05-101-042-0000 21-31-422-037-0000 21-31-422-039-0000 26-05-310-018-0000 26-05-310-018-0000 26-05-101-035-0000 26-05-101-035-0000 26-05-102-033-0000 26-05-102-033-0000 26-05-102-038-0000 26-05-1038-0000 26-05-1038-0000 | 9812 S EWING AVE 9370 S BRANDON AVE 12609 S EXCHANGE AVE 3320 E 88TH ST 2814 E 87TH ST 12814 E 87TH ST 13435 S BRANDON AVE 9547 S EWING AVE 9027 S BURLEY AVE 9025 S MACKINAW AVE 3304 E 88TH ST 8845 S BURLEY AVE 8800 S BUFFALO AVE 8824 S BUFFALO AVE 8838 S BUFFALO AVE | Owned by City | POS-2 RS-2 RS-2 RS-2 B3-2 B3-2 RT-4 C1-2 RS-3 RS-2 RS-2 RT-4 RT-3.5 RT-3.5 RT-3.5 RS-3 | 10 SOUTH CHICAGO 10 EAST SIDE 10 SOUTH CHICAGO 10 HEGEWISCH 10 EAST SIDE 10 SOUTH CHICAGO | Unverified Partially Verified Verified Partially Verified Unverified | 9/20/1969 - 11/30/1999 - - |
| 26-08-102-028-0000 26-06-419-028-0000 26-03-036-029-0000 26-05-101-042-0000 21-31-422-037-0000 21-31-422-039-0000 26-05-310-018-0000 26-05-310-018-0000 26-05-101-035-0000 26-05-101-035-0000 26-05-102-033-0000 26-05-102-033-0000 26-05-103-031-0000 26-05-103-031-0000 26-05-103-031-0000 26-05-103-038-0000 26-05-103-038-0000 26-05-103-038-0000 26-05-103-038-0000 26-05-103-038-0000 | 9812 S EWING AVE 9370 S BRANDON AVE 12609 S EXCHANGE AVE 3320 E 88TH ST 2814 E 87TH ST 13435 S BRANDON AVE 9547 S EWING AVE 9027 S BURLEY AVE 9025 S MACKINAW AVE 3304 E 88TH ST 8845 S BURLEY AVE 8800 S BUFFALO AVE 8824 S BUFFALO AVE 8834 S BUFFALO AVE 8841 S BUFFALO AVE 8841 S BUFFALO AVE 8851 S BUFFALO AVE 8851 S BUFFALO AVE 8851 S BUFFALO AVE 8851 S BUFFALO AVE | Owned by City | POS-2 RS-2 RS-2 RS-2 B3-2 B3-2 RT-4 C1-2 RS-2 RS-2 RS-2 RT-3.5 RT-3.5 RT-3.5 RT-3.5 RT-3.5 RT-3.5 RT-3.5 | 10 SOUTH CHICAGO 10 EAST SIDE 10 SOUTH CHICAGO 10 HEGEWISCH 10 EAST SIDE 10 SOUTH CHICAGO | Unverified Partially Verified Verified Partially Verified Unverified | 9/20/1969 - 11/30/1999 - - |
| 26-08-102-028-0000 26-06-149-028-0000 26-05-101-042-0000 21-31-422-037-0000 21-31-422-039-0000 26-31-403-013-0000 26-05-310-018-0000 26-05-310-018-0000 26-05-101-008-0000 26-05-102-018-0000 26-05-102-018-0000 26-05-102-018-0000 26-05-102-018-0000 26-05-102-018-0000 26-05-103-017-0000 26-05-103-017-0000 26-05-103-017-0000 26-05-103-017-0000 26-05-103-017-0000 26-05-105-001-00000 26-05-105-001-00000 26-05-105-001-00000 | 9812 S EWING AVE 9370 S BRANDON AVE 12609 S EXCHANGE AVE 3320 E 88TH ST 2814 E 87TH ST 2820 E 87TH ST 13435 S BRANDON AVE 9547 S EWING AVE 9027 S BURLEY AVE 9025 S MACKINAW AVE 3304 E 88TH ST 8845 S BURLEY AVE 8800 S BUFFALO AVE 8838 S BUFFALO AVE 8838 S BUFFALO AVE 8838 S BUFFALO AVE 8841 S BUFFALO AVE 8841 S BUFFALO AVE 8855 S BUFFALO AVE 8855 S BUFFALO AVE | Owned by City | POS-2 RS-2 RS-2 RS-2 B3-2 RT-4 C1-2 RS-3 RS-2 RS-2 RT-4 RT-3.5 RT-3.5 RT-3.5 RT-3.5 RT-3.5 | 10 SOUTH CHICAGO 10 EAST SIDE 10 SOUTH CHICAGO | Unverified Partially Verified Verified Partially Verified Unverified | 9/20/1969 - 11/30/1999 - - |
| 26-08-102-028-0000 26-06-419-028-0000 26-03-306-029-0000 26-05-101-042-0000 21-31-422-037-0000 21-31-422-037-0000 21-31-422-037-0000 26-05-310-018-0000 26-05-108-012-0000 26-05-101-008-0000 26-05-101-0035-0000 26-05-102-018-0000 26-05-102-018-0000 26-05-102-038-0000 26-05-102-038-0000 26-05-103-007-0000 26-05-103-027-0000 26-05-103-027-0000 26-05-103-027-0000 26-05-103-027-0000 26-05-103-027-0000 26-05-103-027-0000 26-05-103-027-0000 26-05-103-027-0000 26-06-219-010-0000 | 9812 S EWING AVE 9370 S BRANDON AVE 13609 S EXCHANGE AVE 3320 E 88TH ST 2814 E 87TH ST 13435 S BRANDON AVE 9547 S EWING AVE 9027 S BURLEY AVE 9025 S MACKINAW AVE 3304 E 88TH ST 8840 S BURLEY AVE 8800 S BUFFALO AVE 8830 S BUFFALO AVE 8838 S BUFFALO AVE 8838 S BUFFALO AVE 8841 S BUFFALO AVE 8851 S BUFFALO AVE | Owned by City | POS-2 RS-2 RS-2 RS-2 RS-2 RS-2 RS-2 RT-4 C1-2 RS-3 RS-2 RT-4 RT-3.5 RT-3.5 RT-3.5 RT-3.5 RT-3.5 RT-3.5 RT-3.5 RT-3.5 | 10 SOUTH CHICAGO 10 EAST SIDE 10 SOUTH CHICAGO 10 HEGEWISCH 10 EAST SIDE 10 SOUTH CHICAGO | Unverified Partially Verified Verified Partially Verified Unverified | 9/20/1969 - 11/30/1999 - - |
| 26-08-102-028-0000 26-06-419-028-0000 26-03-30-602-029-0000 26-05-101-042-0000 21-31-422-037-0000 21-31-422-039-0000 26-05-310-018-0000 26-05-310-018-0000 26-05-101-038-0000 26-05-101-038-0000 26-05-102-038-0000 26-05-102-038-0000 26-05-102-038-0000 26-05-103-038-0000 26-05-103-038-0000 26-05-103-038-0000 26-05-103-038-0000 26-05-103-038-0000 26-05-103-038-0000 26-05-103-038-0000 26-05-103-038-0000 26-05-103-038-0000 26-05-103-038-0000 26-05-103-038-0000 26-05-103-038-0000 26-05-103-038-0000 26-05-103-038-0000 26-05-103-038-0000 26-05-103-038-0000 26-05-103-038-0000 | 9812 S EWING AVE 9370 S BRANDON AVE 12609 S EXCHANGE AVE 3320 E 88TH ST 2814 E 87TH ST 13435 S BRANDON AVE 9547 S EWING AVE 9027 S BURLEY AVE 9025 S MACKINAW AVE 3304 E 88TH ST 8845 S BURLEY AVE 8800 S BUFFALO AVE 8824 S BUFFALO AVE 8824 S BUFFALO AVE 8836 S BUFFALO AVE 8831 S BUFFALO AVE 8831 S BUFFALO AVE 8841 S BUFFALO AVE 8841 S BUFFALO AVE 8851 S BUFFALO AVE 8891 S BUFFALO AVE 8991 S BUFFALO AVE 8993 S BUTEY AVE 89930 S BURLEY AVE | Owned by City | POS-2 RS-2 RS-2 RS-2 B3-2 B3-2 RT-4 C1-2 RS-2 RS-2 RT-4 RT-3.5 RT-3.5 RT-3.5 RT-3.5 RT-3.5 RT-3.5 RT-3.5 RT-3.5 RT-3.5 RT-3.5 RT-3.5 RT-3.5 RT-3.5 RT-3.5 RT-3.5 RT-3.5 RT-3.5 RT-3.5 RT-3.5 RT-3.5 RT-3.5 RT-3.5 RT-3.5 RT-3.5 RT-3.5 RT-3.5 RT-3.5 RT-3.5 RT-3.5 RT-3.5 RT-3.5 RT-3.5 RT-3.5 RT-3.5 RT-3.5 RT-3.5 RT-3.5 RT-3.5 RT-3.5 RT-3.5 RT-3.5 RT-3.5 RT-3.5 RT-3.5 RT-3.5 RT-3.5 RT-3.5 RT-3.5 RT-3.5 RT-3.5 RT-3.5 RT-3.5 RT-3.5 RT-3.5 RT-3.5 RT-3.5 RT-3.5 RT-3.5 RT-3.5 RT-3.5 RT-3.5 RT-3.5 RT-3.5 RT-3.5 RT-3.5 RT-3.5 RT-3.5 RT-3.5 RT-3.5 RT-3.5 RT-3.5 RT-3.5 RT-3.5 RT-3.5 RT-3.5 RT-3.5 RT-3.5 RT-3.5 RT-3.5 RT-3.5 RT-3.5 RT-3.5 RT-3.5 RT-3.5 RT-3.5 RT-3.5 RT-3.5 RT-3.5 RT-3.5 RT-3.5 RT-3.5 RT-3.5 RT-3.5 RT-3.5 RT-3.5 RT-3.5 RT-3.5 RT-3.5 RT-3.5 RT-3.5 RT-3.5 RT-3.5 RT-3.5 RT-3.5 RT-3.5 RT-3.5 RT-3.5 RT-3.5 RT-3.5 RT-3.5 RT-3.5 RT-3.5 RT-3.5 RT-3.5 RT-3.5 RT-3.5 RT-3.5 RT-3.5 RT-3.5 RT-3.5 RT-3.5 RT-3.5 RT-3.5 RT-3.5 RT-3.5 RT-3.5 RT-3.5 RT-3.5 RT-3.5 RT-3.5 RT-3.5 RT-3.5 RT-3.5 RT-3.5 RT-3.5 RT-3.5 RT-3.5 RT-3.5 RT-3.5 RT-3.5 RT-3.5 RT-3.5 RT-3.5 RT-3.5 RT-3.5 RT-3.5 RT-3.5 RT-3.5 RT-3.5 RT-3.5 RT-3.5 RT-3.5 RT-3.5 RT-3.5 RT-3.5 RT-3.5 RT-3.5 RT-3.5 RT-3.5 RT-3.5 RT-3.5 RT-3.5 RT-3.5 RT-3.5 RT-3.5 RT-3.5 RT-3.5 RT-3.5 RT-3.5 RT-3.5 RT-3.5 RT-3.5 RT-3.5 RT-3.5 RT-3.5 RT-3.5 RT-3.5 RT-3.5 RT-3.5 RT-3.5 RT-3.5 RT-3.5 RT-3.5 RT-3.5 RT-3.5 RT-3.5 RT-3.5 RT-3.5 RT-3.5 RT-3.5 RT-3.5 RT-3.5 RT-3.5 RT-3.5 RT-3.5 RT-3.5 RT-3.5 RT-3.5 RT-3.5 RT-3.5 RT-3.5 RT-3.5 RT-3.5 RT-3.5 RT-3.5 RT-3.5 RT-3.5 RT-3.5 RT-3.5 RT-3.5 RT-3.5 RT-3.5 RT-3.5 RT-3.5 RT-3.5 RT-3.5 RT-3.5 RT-3.5 RT-3.5 RT-3.5 RT-3.5 RT-3.5 RT-3.5 RT-3.5 RT-3.5 RT-3.5 RT-3.5 RT-3.5 RT-3.5 RT-3.5 RT-3.5 RT-3.5 RT-3.5 RT-3.5 RT-3.5 RT-3.5 RT-3.5 RT-3.5 RT-3.5 RT-3.5 RT-3.5 RT-3.5 RT-3.5 RT-3.5 RT-3.5 RT-3.5 RT-3.5 RT-3.5 RT-3.5 RT-3.5 RT-3.5 RT-3.5 RT-3.5 RT-3.5 RT-3.5 RT-3.5 RT-3.5 RT-3.5 RT-3.5 RT-3.5 RT-3.5 RT-3.5 RT-3.5 RT-3.5 RT-3.5 RT-3.5 RT-3.5 RT-3.5 RT-3.5 RT-3.5 RT-3.5 RT-3.5 RT-3.5 RT-3.5 RT-3.5 RT-3.5 RT-3.5 RT-3.5 RT-3.5 RT-3.5 RT-3.5 RT-3.5 RT-3.5 RT-3.5 RT | 10 SOUTH CHICAGO 10 EAST SIDE 10 SOUTH CHICAGO | Unverified Partially Verified Verified Partially Verified Unverified | 9/20/1969 - 11/30/1999 - - |
| 26-08-102-028-0000 26-05-101-042-0000 26-05-101-042-0000 21-31-422-037-0000 21-31-422-039-0000 26-31-403-013-0000 26-05-310-018-0000 26-05-310-018-0000 26-05-101-008-0000 26-05-102-013-0000 26-05-102-013-0000 26-05-102-013-0000 26-05-102-013-0000 26-05-103-017-0000 26-05-103-017-0000 26-05-103-017-0000 26-05-103-017-0000 26-05-103-017-0000 26-05-103-017-0000 26-05-103-017-0000 26-05-103-017-0000 26-05-103-017-0000 26-05-103-017-0000 26-05-113-017-0000 26-05-113-017-0000 26-05-113-017-0000 | 9812 S EWING AVE 9370 S BRANDON AVE 12609 S EXCHANGE AVE 3320 E 88TH ST 2814 E 87TH ST 12814 E 87TH ST 13435 S BRANDON AVE 9547 S EWING AVE 9027 S BURLEY AVE 9027 S BURLEY AVE 8002 S MACKINAW AVE 3304 E 88TH ST 8845 S BURLEY AVE 8800 S BUFFALO AVE 8838 S BUFFALO AVE 8838 S BUFFALO AVE 8838 S BUFFALO AVE 88415 S BUFFALO AVE 8855 S BUFFALO AVE 8901 S BUFFALO AVE 8901 S BUFFALO AVE 8935 S BALTIMORE AVE 8935 S BALTIMORE AVE 8936 S BALTIMORE AVE | Owned by City | POS-2 RS-2 RS-2 RS-2 B3-2 RT-4 C1-2 RS-3 RS-2 RT-4 RT-3.5 | 10 SOUTH CHICAGO 10 EAST SIDE 10 SOUTH CHICAGO | Unverified Partially Verified Verified Partially Verified Unverified | 9/20/1969 - 11/30/1999 - - |
| 26-08-102-028-0000 26-06-419-028-0000 26-03-306-029-0000 26-05-101-042-0000 21-31-422-037-0000 21-31-422-037-0000 26-05-310-018-0000 26-05-310-018-0000 26-05-110-008-0000 26-05-102-018-0000 26-05-102-018-0000 26-05-102-038-0000 26-05-102-038-0000 26-05-102-038-0000 26-05-103-007-0000 26-05-103-007-0000 26-05-103-007-0000 26-05-103-007-0000 26-05-103-007-0000 26-05-103-007-0000 26-05-103-007-0000 26-05-103-007-0000 26-05-103-007-0000 26-05-103-007-0000 26-05-113-002-0000 26-05-113-002-0000 26-05-113-002-0000 26-05-113-002-0000 26-05-113-002-0000 26-05-113-002-0000 | 9812 S EWING AVE 9370 S BRANDON AVE 12609 S EXCHANGE AVE 3320 E 88TH ST 2814 E 87TH ST 13435 S BRANDON AVE 9547 S EWING AVE 9027 S BURLEY AVE 9025 S MACKINAW AVE 3304 E 88TH ST 8840 S BURLEY AVE 8800 S BUFFALO AVE 8840 S BUFFALO AVE 8841 S BUFFALO AVE 8855 S BUFFALO AVE 8901 S BUFFALO AVE 8901 S BUFFALO AVE 8911 S BUFFALO AVE 8935 S BUFFALO AVE | Owned by City | POS-2 RS-2 RS-2 RS-2 RS-2 B3-2 RT-4 C1-2 RS-3 RS-2 RT-4 RT-3.5 RT | 10 SOUTH CHICAGO 10 EAST SIDE 10 SOUTH CHICAGO | Unverified Partially Verified Verified Partially Verified Unverified | 9/20/1969 - 11/30/1999 - - |
| 26-08-102-028-0000 26-06-419-028-0000 26-03-30-60-029-0000 26-05-101-042-0000 21-31-422-037-0000 21-31-422-039-0000 26-05-310-018-0000 26-05-310-018-0000 26-05-101-038-0000 26-05-101-038-0000 26-05-102-038-0000 26-05-102-038-0000 26-05-102-038-0000 26-05-103-038-0000 26-05-103-038-0000 26-05-103-038-0000 26-05-103-038-0000 26-05-103-038-0000 26-05-103-038-0000 26-05-103-038-0000 26-05-103-038-0000 26-05-103-038-0000 26-05-103-038-0000 26-05-113-028-0000 26-05-113-028-0000 26-05-113-028-0000 26-05-113-028-0000 26-05-113-028-0000 26-05-113-028-0000 26-05-113-028-0000 26-05-113-028-0000 26-05-113-028-0000 26-05-113-028-0000 26-05-113-028-0000 | 9812 S EWING AVE 9370 S BRANDON AVE 12609 S EXCHANGE AVE 3320 E 88TH ST 2814 E 87TH ST 13435 S BRANDON AVE 9547 S EWING AVE 9027 S BURLEY AVE 9025 S MACKINAW AVE 3304 E 88TH ST 8845 S BURLEY AVE 8800 S BUFFALO AVE 8824 S BUFFALO AVE 8824 S BUFFALO AVE 8825 S BUFFALO AVE 8836 S BUFFALO AVE 8836 S BUFFALO AVE 8813 F S BUFFALO AVE 8813 F S BUFFALO AVE 8931 S BURLEY AVE 9113 S MACKINAW AVE 9132 S MACKINAW AVE 9132 S MACKINAW AVE 9132 S MACKINAW AVE 9132 S MACKINAW AVE | Owned by City | POS-2 RS-2 RS-2 RS-2 RS-2 RS-3 RT-4 C1-2 RS-2 RS-2 RS-2 RS-2 RT-3.5 RT-3.5 RT-3.5 RT-3.5 RT-3.5 RT-3.5 RT-3.5 RT-3.5 RT-3.5 RT-4 RT-4 RT-4 RM-5 RT-4 RM-5 | 10 SOUTH CHICAGO 10 EAST SIDE 10 SOUTH CHICAGO | Unverified Partially Verified Verified Partially Verified Unverified | 9/20/1969 - 11/30/1999 - - |
| 26-08-102-028-0000 26-06-419-028-0000 26-03-306-029-0000 26-05-101-042-0000 21-31-422-037-0000 21-31-422-037-0000 26-05-310-018-0000 26-05-310-018-0000 26-05-110-008-0000 26-05-102-018-0000 26-05-102-018-0000 26-05-102-038-0000 26-05-102-038-0000 26-05-102-038-0000 26-05-103-007-0000 26-05-103-007-0000 26-05-103-007-0000 26-05-103-007-0000 26-05-103-007-0000 26-05-103-007-0000 26-05-103-007-0000 26-05-103-007-0000 26-05-103-007-0000 26-05-103-007-0000 26-05-113-002-0000 26-05-113-002-0000 26-05-113-002-0000 26-05-113-002-0000 26-05-113-002-0000 26-05-113-002-0000 | 9812 S EWING AVE 9370 S BRANDON AVE 12609 S EXCHANGE AVE 3320 E 88TH ST 2814 E 87TH ST 13435 S BRANDON AVE 9547 S EWING AVE 9027 S BURLEY AVE 9025 S MACKINAW AVE 3304 E 88TH ST 8840 S BURLEY AVE 8800 S BUFFALO AVE 8840 S BUFFALO AVE 8841 S BUFFALO AVE 8855 S BUFFALO AVE 8901 S BUFFALO AVE 8901 S BUFFALO AVE 8911 S BUFFALO AVE 8935 S BUFFALO AVE | Owned by City | POS-2 RS-2 RS-2 RS-2 RS-2 B3-2 RT-4 C1-2 RS-3 RS-2 RT-4 RT-3.5 RT | 10 SOUTH CHICAGO 10 EAST SIDE 10 SOUTH CHICAGO | Unverified Partially Verified Verified Partially Verified Unverified | 9/20/1969 - 11/30/1999 - - |
| 26-08-102-028-0000 26-05-101-042-0000 26-05-101-042-0000 21-31-422-037-0000 21-31-422-037-0000 21-31-422-039-0000 26-05-310-018-0000 26-05-310-018-0000 26-05-101-008-0000 26-05-101-008-0000 26-05-102-018-0000 26-05-102-018-0000 26-05-102-018-0000 26-05-102-018-0000 26-05-103-019-0000 26-05-103-019-0000 26-05-103-019-0000 26-05-103-019-0000 26-05-103-019-0000 26-05-113-022-0000 26-05-113-023-0000 26-05-113-028-0000 26-05-113-028-0000 26-05-113-028-0000 26-05-113-028-0000 26-05-113-028-0000 26-05-113-028-0000 26-05-113-028-0000 26-05-113-028-0000 26-05-113-028-0000 26-05-113-028-0000 26-05-113-028-0000 26-05-113-028-0000 | 9812 S EWING AVE 9370 S BRANDON AVE 12609 S EXCHANGE AVE 3320 E 88TH ST 2814 E 87TH ST 12814 E 87TH ST 13435 S BRANDON AVE 9547 S EWING AVE 9027 S BURLEY AVE 9025 S MACKINAW AVE 3304 E 88TH ST 8845 S BURLEY AVE 8800 S BUFFALO AVE 8838 S BUFFALO AVE 8838 S BUFFALO AVE 8838 S BUFFALO AVE 8935 S BALTIMORE AVE 8935 S BALTIMORE AVE 9330 S BURLEY AVE | Owned by City | POS-2 RS-2 RS-2 RS-2 RS-2 B3-2 RT-4 C1-2 RS-3 RS-2 RT-4 RT-3.5 RT-4 RS-2 RT-4 RM-5 RT-4 RM-5 RT-4 | 10 SOUTH CHICAGO 10 EAST SIDE 10 SOUTH CHICAGO | Unverified Partially Verified Verified Partially Verified Unverified | 9/20/1969 - 11/30/1999 - - |
| 26-08-102-028-0000 26-06-419-028-0000 26-03-30-6029-0000 26-05-101-042-0000 21-31-422-037-0000 21-31-422-037-0000 21-31-422-037-0000 26-05-310-018-0000 26-05-310-018-0000 26-05-110-008-0000 26-05-102-018-0000 26-05-102-018-0000 26-05-102-038-0000 26-05-102-038-0000 26-05-103-007-0000 26-05-103-007-0000 26-05-103-007-0000 26-05-103-007-0000 26-05-103-007-0000 26-05-103-007-0000 26-05-103-007-0000 26-05-113-007-0000 26-06-219-010-0000 26-06-219-010-0000 26-06-219-010-0000 26-06-218-013-0000 26-06-218-026-0000 26-06-218-026-0000 26-06-218-026-0000 26-06-218-026-0000 26-06-218-026-0000 26-06-218-026-0000 | 9812 S EWING AVE 9370 S BRANDON AVE 12609 S EXCHANGE AVE 3320 E 88TH ST 2814 E 87TH ST 13435 S BRANDON AVE 9547 S EWING AVE 9027 S BURLEY AVE 9025 S MACKINAW AVE 3304 E 88TH ST 8840 S BURLEY AVE 8800 S BUFFALO AVE 8840 S BUFFALO AVE 8841 S BUFFALO AVE 8911 S BUFFALO AVE 8911 S BUFFALO AVE 8911 S BUFFALO AVE 8918 S BUFFALO AVE 8915 S BUFFALO AVE 8915 S BUFFALO AVE 8935 S BUFFALO AVE 8915 S BUFFALO AVE 8936 S BURLEY AVE 9118 S MACKINAW AVE 9118 S MACKINAW AVE 912 S BALTIMORE AVE 8910 S BALTIMORE AVE 8912 S BALTIMORE AVE | Owned by City | POS-2 RS-2 RS-2 RS-2 RS-2 RS-2 RS-3 RS-2 RT-4 RT-3.5 RS-3 RS-3 RT-3.5 RT-3.5 RT-3.5 RT-3.5 RT-3.5 RT-3.5 RT-4 RT-4 RT-4 RT-4 RT-4 RT-4 RT-4 RT-4 | 10 SOUTH CHICAGO 10 EAST SIDE 10 SOUTH CHICAGO | Unverified Partially Verified Verified Partially Verified Unverified | 9/20/1969 - 11/30/1999 - - |
| 26-08-102-028-0000 26-06-419-028-0000 26-03-30-60-029-0000 26-05-101-042-0000 21-31-422-037-0000 21-31-422-039-0000 26-05-310-018-0000 26-05-310-018-0000 26-05-310-018-0000 26-05-101-038-0000 26-05-101-038-0000 26-05-102-038-0000 26-05-102-038-0000 26-05-102-038-0000 26-05-103-038-0000 26-05-103-038-0000 26-05-103-038-0000 26-05-103-038-0000 26-05-103-038-0000 26-05-103-038-0000 26-05-103-038-0000 26-05-103-038-0000 26-05-103-038-0000 26-05-113-028-0000 26-05-113-028-0000 26-05-113-028-0000 26-06-218-025-0000 26-06-218-025-0000 26-06-218-025-0000 26-06-218-025-0000 26-06-218-025-0000 26-06-218-025-0000 26-06-218-025-0000 26-06-218-025-0000 26-06-218-025-0000 26-06-218-025-0000 26-06-218-025-0000 26-06-218-025-0000 26-06-218-025-0000 26-06-218-025-0000 26-06-218-025-0000 26-06-218-025-0000 | 9812 S EWING AVE 9370 S BRANDON AVE 12609 S EXCHANGE AVE 3320 E 88TH ST 2814 E 87TH ST 13435 S BRANDON AVE 9547 S EWING AVE 9027 S BURLEY AVE 9025 S MACKINAW AVE 3304 E 88TH ST 8845 S BURLEY AVE 8800 S BUFFALO AVE 8845 S BURLEY AVE 8804 S BUFFALO AVE 8845 S BURLEY AVE 9034 S BUFFALO AVE 8841 S BUFFALO AVE 8841 S BUFFALO AVE 8841 S BUFFALO AVE 8841 S BUFFALO AVE 8931 S BUFFALO AVE 8931 S BUFFALO AVE 8913 S BUFFALO AVE 8913 S BUFFALO AVE 8913 S BUFFALO AVE 8913 S BUFFALO AVE 8931 S BALTIMORE AVE 9132 S MACKINAW AVE 9132 S MACKINAW AVE 9132 S BALTIMORE AVE 8912 S BALTIMORE AVE 8912 S BALTIMORE AVE 8912 S BALTIMORE AVE | Owned by City | POS-2 RS-2 RS-2 RS-2 RS-2 RS-3 RS-2 RT-4 C1-2 RS-2 RS-2 RT-4 RT-3.5 RT-3.5 RT-3.5 RT-3.5 RT-3.5 RT-3.5 RT-3.5 RT-4 RT-4 RT-4 RT-4 RT-4 RT-4 RT-4 RT-4 | 10 SOUTH CHICAGO 10 EAST SIDE 10 SOUTH CHICAGO | Unverified Partially Verified Verified Partially Verified Unverified | 9/20/1969 - 11/30/1999 - - |
| 26-08-102-028-0000 26-06-419-028-0000 26-03-306-029-0000 26-05-101-042-0000 21-31-422-039-0000 26-31-403-013-0000 26-05-310-018-0000 26-05-310-018-0000 26-05-310-018-0000 26-05-101-038-0000 26-05-101-038-0000 26-05-102-038-0000 26-05-102-038-0000 26-05-102-038-0000 26-05-103-038-0000 26-05-103-038-0000 26-05-103-038-0000 26-05-103-038-0000 26-05-103-038-0000 26-05-103-038-0000 26-05-103-038-0000 26-05-103-038-0000 26-05-103-038-0000 26-05-103-038-0000 26-05-103-038-0000 26-05-113-028-0000 26-06-218-028-0000 26-06-218-028-0000 26-06-218-028-0000 26-06-218-038-0000 26-06-218-038-0000 26-06-218-038-0000 26-06-218-038-0000 26-06-218-038-00000 26-06-218-038-00000 26-06-218-038-00000 26-06-218-038-00000 26-06-218-038-00000 26-06-218-038-00000 26-31-204-033-00000 26-31-204-033-00000 26-31-204-033-00000 21-33-2204-045-00000 | 9812 S EWING AVE 9370 S BRANDON AVE 12609 S EXCHANGE AVE 3320 E 88TH ST 2814 E 87TH ST 13435 S BRANDON AVE 9547 S EWING AVE 9027 S BURLEY AVE 9025 S MACKINAW AVE 3304 E 88TH ST 8845 S BURLEY AVE 8800 S BUFFALO AVE 8845 S BURLEY AVE 8801 S BUFFALO AVE 8845 S BURLEY AVE 9034 S BUFFALO AVE 8841 S BUFFALO AVE 8841 S BUFFALO AVE 8841 S BUFFALO AVE 8913 S BURLEY AVE 9118 S MACKINAW AVE 9132 S MACKINAW AVE 9132 S MACKINAW AVE 9132 S BALTIMORE AVE 8912 S BALTIMORE AVE 8912 S BALTIMORE AVE 10556 S AVENUE L 2956 E 127TH ST 3312 E 1315T ST 3312 E 1315T ST 3315 SURLEY AVE | Owned by City | POS-2 RS-2 RS-2 RS-2 RS-2 RS-2 RS-3 RS-2 RS-2 RS-2 RS-2 RS-3 RS-3 RT-3.5 | 10 SOUTH CHICAGO 10 EAST SIDE 10 SOUTH CHICAGO 11 SOUTH CHICAGO 11 SOUTH CHICAGO 11 SOUTH CHICAGO 12 SOUTH CHICAGO 13 CALUMET HEIGHTS 10 SOUTH CHICAGO | Unverified Partially Verified Verified Partially Verified Unverified | 9/20/1969 - 11/30/1999 - - |
| 26-08-102-028-0000 26-05-101-042-0000 21-31-422-037-0000 21-31-422-037-0000 21-31-422-039-0000 26-05-310-018-0000 26-05-310-018-0000 26-05-310-018-0000 26-05-101-008-0000 26-05-101-008-0000 26-05-102-018-0000 26-05-102-018-0000 26-05-102-038-0000 26-05-102-038-0000 26-05-102-038-0000 26-05-103-0000 26-05-103-0000 26-05-103-0000 26-05-103-0000 26-05-103-0000 26-05-103-0000 26-05-103-0000 26-05-103-0000 26-05-103-0000 26-05-103-0000 26-05-103-0000 26-05-113-023-0000 26-05-113-023-0000 26-05-113-023-0000 26-05-113-032-0000 26-05-113-032-0000 26-05-113-032-0000 26-05-113-032-0000 26-05-113-032-0000 26-05-113-032-0000 26-05-113-032-0000 26-05-113-032-0000 26-05-113-032-0000 26-05-113-032-0000 26-05-113-032-0000 26-05-113-032-0000 26-05-113-032-0000 26-05-13-04-033-0000 26-05-31-04-033-0000 26-05-31-04-033-0000 26-05-31-04-033-0000 26-05-31-04-033-0000 26-05-31-04-04-00000 21-31-204-045-00000 | 9812 S EWING AVE 9370 S BRANDON AVE 12609 S EXCHANGE AVE 3320 E 88TH ST 2814 E 87TH ST 12814 E 87TH ST 13435 S BRANDON AVE 9547 S EWING AVE 9027 S BURLEY AVE 9025 S MACKINAW AVE 3304 E 88TH ST 8845 S BURLEY AVE 8800 S BUFFALO AVE 8800 S BUFFALO AVE 8838 S BUFFALO AVE 8838 S BUFFALO AVE 8838 S BUFFALO AVE 8838 S BUFFALO AVE 8901 S BUFFALO AVE 8901 S BUFFALO AVE 8901 S BUFFALO AVE 8910 S BUFFALO AVE 8910 S BUFFALO AVE 8910 S BUFFALO AVE 8910 S BUFFALO AVE 8935 S BALTIMORE AVE 8910 S BALTIMORE AVE 8912 S BALTIMORE AVE 8912 S BALTIMORE AVE 10556 S AVENUE L 10566 S AVENUE L 10566 S AVENUE L 10566 S AVENUE L 10566 S MUSKEGON AVE 8454 S BUFFALO AVE | Owned by City | POS-2 RS-2 RS-2 RS-2 RS-2 RS-2 RS-3 RS-2 RT-4 C1-2 RS-3 RS-2 RT-4 RT-3.5 RT-3.5 RT-3.5 RT-3.5 RT-3.5 RT-3.5 RT-4 RS-2 RT-4 RM-5 RT-4 RT-4 RT-4 RT-4 RT-4 RT-4 RT-4 RT-4 | 10 SOUTH CHICAGO 10 EAST SIDE 10 SOUTH CHICAGO 10 FERSISIE 10 SOUTH CHICAGO 11 CHICAGO 10 SOUTH CHICAGO 10 SOUTH CHICAGO 10 SOUTH CHICAGO 10 SOUTH CHICAGO | Unverified Partially Verified Verified Verified Unverified | 9/20/1969 - 11/30/1999 - - |
| 26-08-102-028-0000 26-06-419-028-0000 26-03-30-60-029-0000 26-05-101-042-0000 21-31-422-037-0000 21-31-422-037-0000 21-31-422-039-0000 26-03-101-018-0000 26-05-310-018-0000 26-05-110-008-0000 26-05-102-018-0000 26-05-102-018-0000 26-05-102-038-0000 26-05-102-038-0000 26-05-102-038-0000 26-05-103-007-0000 26-05-103-007-0000 26-05-103-007-0000 26-05-103-007-0000 26-05-103-007-0000 26-05-103-007-0000 26-05-113-002-0000 26-05-113-002-0000 26-06-218-018-0000 26-06-218-018-0000 26-06-218-018-0000 26-06-218-018-0000 26-06-218-018-0000 26-06-218-018-0000 26-06-218-018-0000 26-06-218-018-0000 26-06-218-018-0000 26-06-218-018-0000 26-06-218-018-0000 26-06-218-018-0000 26-06-218-018-0000 26-06-218-018-0000 26-06-218-018-0000 26-06-218-018-0000 26-06-213-038-0000 26-06-413-038-0000 26-06-413-038-00000 26-06-413-038-00000 | 9812 S EWING AVE 9370 S BRANDON AVE 12609 S EXCHANGE AVE 3320 E 88TH ST 2814 E 87TH ST 13435 S BRANDON AVE 9547 S EWING AVE 9027 S BURLEY AVE 9025 S MACKINAW AVE 3304 E 88TH ST 8840 S BURLEY AVE 8800 S BUFFALO AVE 8840 S BUFFALO AVE 8841 S BUFFALO AVE 8841 S BUFFALO AVE 8841 S BUFFALO AVE 8841 S BUFFALO AVE 8901 S BUFFALO AVE 8911 S BUFFALO AVE 8911 S BUFFALO AVE 8918 S BALTIMORE AVE 8930 S BURLEY AVE 9118 S MACKINAW AVE 9132 S MACKINAW AVE 9132 S BALTIMORE AVE 8912 S BALTIMORE AVE 10556 S AVENUE L 2956 E 127TH ST 3312 E 131ST ST 9356 S MUSKEGON AVE 8454 S BURLEY AVE 9220 S BURLEY AVE 9220 S BURLEY AVE | Owned by City | POS-2 RS-2 RS-2 RS-2 RS-2 RS-2 RS-3 RS-2 RT-4 RT-3.5 RS-3 RS-3 RT-3.5 RT-3.5 RT-3.5 RT-3.5 RT-3.5 RT-4 RT-4 RT-4 RT-4 RT-4 RT-4 RT-4 RT-4 | 10 SOUTH CHICAGO 10 EAST SIDE 10 SOUTH CHICAGO | Unverified Partially Verified Verified Verified Unverified | 9/20/1969 - 11/30/1999 - - |
| 26-08-102-028-0000 26-06-149-028-0000 26-05-101-042-0000 21-31-422-037-0000 21-31-422-039-0000 26-31-0018-0000 26-31-0018-0000 26-31-0018-0000 26-05-310-018-0000 26-05-310-018-0000 26-05-101-008-0000 26-05-102-018-0000 26-05-102-018-0000 26-05-102-018-0000 26-05-102-018-0000 26-05-102-018-0000 26-05-103-0000 26-05-103-0000 26-05-103-0000 26-05-103-0000 26-05-103-0000 26-05-103-0000 26-05-103-0000 26-05-103-0000 26-05-103-0000 26-05-103-0000 26-05-103-0000 26-05-103-0000 26-05-103-0000 26-05-113-028-0000 26-05-113-028-0000 26-06-218-036-0000 26-06-218-036-0000 26-06-218-036-0000 26-06-311-036-0000 26-06-311-036-0000 26-06-311-036-0000 26-06-311-036-0000 26-06-311-036-0000 26-06-311-036-0000 26-06-413-030-00000 26-06-413-030-00000 26-06-413-030-00000 26-06-413-040-00000 | 9812 S EWING AVE 9370 S BRANDON AVE 12609 S EXCHANGE AVE 3320 E 88TH ST 2814 E 87TH ST 2814 E 87TH ST 13435 S BRANDON AVE 9547 S EWING AVE 9027 S BURLEY AVE 9025 S MACKINAW AVE 3304 E 88TH ST 8845 S BURLEY AVE 8800 S BUFFALO AVE 8830 S BUFFALO AVE 8838 S BUFFALO AVE 8838 S BUFFALO AVE 8838 S BUFFALO AVE 8838 S BUFFALO AVE 8835 S BUFFALO AVE 8835 S BUFFALO AVE 8855 S BUFFALO AVE 8855 S BUFFALO AVE 8913 S BUFFALO AVE 8914 S MACKINAW AVE 9122 S BALTIMORE AVE 9125 S ALTIMORE AVE 8912 S BALTIMORE AVE 8912 S BALTIMORE AVE 8912 S BURLEY AVE 9220 S BURLEY AVE 9220 S BURLEY AVE 9220 S BURLEY AVE | Owned by City | POS-2 RS-2 RS-2 RS-2 RS-2 RS-2 RS-2 RS-3 RS-2 RT-4 C1-2 RS-3 RS-2 RT-4 RT-3.5 RT-3.5 RT-3.5 RT-3.5 RT-3.5 RT-3.5 RT-4 RT-4 RT-4 RT-4 RT-4 RT-4 RT-4 RT-4 | 10 SOUTH CHICAGO 10 EAST SIDE 10 SOUTH CHICAGO 10 HEGEWISCH 10 SOUTH CHICAGO | Unverified Partially Verified Verified Partially Verified Verified Unverified | 9/20/1969 - 11/30/1999 - - |
| 26-08-102-028-0000 26-06-419-028-0000 26-03-306-029-0000 26-05-101-042-0000 21-31-422-037-0000 21-31-422-037-0000 21-31-422-039-0000 26-05-310-018-0000 26-05-310-018-0000 26-05-101-008-0000 26-05-101-008-0000 26-05-102-018-0000 26-05-102-018-0000 26-05-102-033-0000 26-05-102-033-0000 26-05-103-031-0000 26-05-103-0000 26-05-108-001-0000 26-05-108-001-0000 26-05-108-001-0000 26-05-108-001-0000 26-05-108-001-0000 26-05-108-001-0000 26-05-108-001-0000 26-05-113-023-0000 26-05-113-023-0000 26-06-218-026-0000 26-06-218-026-0000 26-06-218-026-0000 26-06-321-036-0000 26-06-321-036-0000 26-06-321-036-0000 26-06-321-036-0000 26-06-321-036-0000 26-06-31-030-0000 26-06-31-030-0000 26-06-31-030-0000 26-06-31-030-0000 26-06-413-030-0000 26-06-413-030-0000 26-06-413-030-0000 26-06-413-030-00000 26-06-413-030-00000 26-06-413-030-000000 26-06-413-040-00000 | 9812 S EWING AVE 9370 S BRANDON AVE 12609 S EXCHANGE AVE 3320 E 88TH ST 2814 E 87TH ST 12814 E 87TH ST 13435 S BRANDON AVE 9547 S EWING AVE 9027 S BURLEY AVE 9025 S MACKINAW AVE 3304 E 88TH ST 8845 S BURLEY AVE 8800 S BUFFALO AVE 8800 S BUFFALO AVE 8838 S BUFFALO AVE 8838 S BUFFALO AVE 8838 S BUFFALO AVE 8838 S BUFFALO AVE 8931 S BUFFALO AVE 8901 S BUFFALO AVE 8901 S BUFFALO AVE 8911 S BUFFALO AVE 8911 S BUFFALO AVE 8931 S BUFFALO AVE 8932 S BUFFALO AVE 8330 S BURLEY AVE 3302 E 92ND ST 8910 S BALTIMORE AVE 10556 S AVENUE L 2956 E 127TH ST 3312 E 131ST ST 3365 S MUSKEGON AVE 8454 S BURLEY AVE 220 S BURLEY AVE 2206 E 93RD ST 2224 S BURLEY AVE | Owned by City | POS-2 RS-2 RS-2 RS-2 RS-2 RS-2 RS-3 RS-2 RT-4 C1-2 RS-3 RS-2 RT-4 RT-3.5 | 10 SOUTH CHICAGO 10 EAST SIDE 10 SOUTH CHICAGO | Unverified Partially Verified Verified Verified Unverified | 9/20/1969 - 11/30/1999 - - |
| 26-08-102-028-0000 26-06-149-028-0000 26-05-101-042-0000 21-31-422-037-0000 21-31-422-039-0000 26-31-0018-0000 26-31-0018-0000 26-31-0018-0000 26-05-310-018-0000 26-05-310-018-0000 26-05-101-008-0000 26-05-102-018-0000 26-05-102-018-0000 26-05-102-018-0000 26-05-102-018-0000 26-05-102-018-0000 26-05-103-0000 26-05-103-0000 26-05-103-0000 26-05-103-0000 26-05-103-0000 26-05-103-0000 26-05-103-0000 26-05-103-0000 26-05-103-0000 26-05-103-0000 26-05-103-0000 26-05-103-0000 26-05-103-0000 26-05-113-028-0000 26-05-113-028-0000 26-06-218-036-0000 26-06-218-036-0000 26-06-218-036-0000 26-06-311-036-0000 26-06-311-036-0000 26-06-311-036-0000 26-06-311-036-0000 26-06-311-036-0000 26-06-311-036-0000 26-06-413-030-00000 26-06-413-030-00000 26-06-413-030-00000 26-06-413-040-00000 | 9812 S EWING AVE 9370 S BRANDON AVE 12609 S EXCHANGE AVE 3320 E 88TH ST 2814 E 87TH ST 13435 S BRANDON AVE 9547 S EWING AVE 9027 S BURLEY AVE 9025 S MACKINAW AVE 3304 E 88TH ST 8840 S BURLEY AVE 8800 S BUFFALO AVE 8840 S BUFFALO AVE 8841 S BUFFALO AVE 8842 S BUFFALO AVE 8841 S BUFFALO AVE 8841 S BUFFALO AVE 8911 S BUFFALO AVE 8915 S BUTFALO AVE 8915 S BUTFALO AVE 8915 S BUTFALO AVE 8915 S BUTFALO AVE 8935 S BUTFALO AVE 8936 S BUTFALO AVE 8931 S BUTFALO AVE 8931 S BUTFALO AVE 8931 S BUTFALO AVE 8931 S BALTIMORE AVE 9118 S MACKINAW AVE 9132 S MACKINAW AVE 9132 S BALTIMORE AVE 1185 S S EVIN ST 8910 S BALTIMORE AVE 1185 S AVENUE L 12956 E 127TH ST 1312 E 1315T ST 1332 E 1315T ST 1332 S BUNLEY AVE 1220 S BURLEY AVE 1220 S BURLEY AVE 1220 S BURLEY AVE 10120 S COMMERCIAL AVE | Owned by City | POS-2 RS-2 RS-2 RS-2 RS-2 RS-2 RS-2 RS-3 RS-2 RT-4 C1-2 RS-3 RS-2 RT-4 RT-3.5 RT-3.5 RT-3.5 RT-3.5 RT-3.5 RT-3.5 RT-4 RT-4 RT-4 RT-4 RT-4 RT-4 RT-4 RT-4 | 10 SOUTH CHICAGO 10 EAST SIDE 10 SOUTH CHICAGO | Unverified Partially Verified Verified Partially Verified Verified Unverified | 9/20/1969 - 11/30/1999 - - |
| 26-08-102-028-0000 26-06-419-028-0000 26-03-30-60-029-0000 26-31-30-60-029-0000 21-31-422-037-0000 21-31-422-037-0000 21-31-422-039-0000 26-03-101-018-0000 26-05-310-018-0000 26-05-110-008-0000 26-05-102-018-0000 26-05-102-018-0000 26-05-102-038-0000 26-05-102-038-0000 26-05-102-038-0000 26-05-103-007-0000 26-05-103-007-0000 26-05-103-007-0000 26-05-103-007-0000 26-05-103-007-0000 26-05-103-007-0000 26-05-113-007-0000 26-06-219-010-0000 26-06-219-010-0000 26-06-218-026-0000 26-06-218-026-0000 26-06-218-026-0000 26-06-218-026-0000 26-06-218-026-0000 26-06-218-026-0000 26-06-218-026-0000 26-06-218-026-0000 26-06-218-026-0000 26-06-218-026-0000 26-06-218-026-0000 26-06-413-030-0000 26-06-413-030-0000 26-06-413-030-0000 26-06-413-030-0000 26-06-413-030-0000 26-06-413-030-0000 26-06-413-040-0000 26-06-413-040-0000 26-06-413-040-0000 26-06-413-040-0000 | 9812 S EWING AVE 9370 S BRANDON AVE 12609 S EXCHANGE AVE 3320 E 88TH ST 2814 E 87TH ST 12814 E 87TH ST 13435 S BRANDON AVE 9547 S EWING AVE 9027 S BURLEY AVE 9025 S MACKINAW AVE 3304 E 88TH ST 8845 S BURLEY AVE 8800 S BUFFALO AVE 8800 S BUFFALO AVE 8838 S BUFFALO AVE 8838 S BUFFALO AVE 8838 S BUFFALO AVE 8838 S BUFFALO AVE 8931 S BUFFALO AVE 8901 S BUFFALO AVE 8901 S BUFFALO AVE 8911 S BUFFALO AVE 8911 S BUFFALO AVE 8931 S BUFFALO AVE 8932 S BUFFALO AVE 8330 S BURLEY AVE 3302 E 92ND ST 8910 S BALTIMORE AVE 10556 S AVENUE L 2956 E 127TH ST 3312 E 131ST ST 3365 S MUSKEGON AVE 8454 S BURLEY AVE 220 S BURLEY AVE 2206 E 93RD ST 2224 S BURLEY AVE | Owned by City | POS-2 RS-2 RS-2 RS-2 RS-2 RS-2 RS-3 RS-2 RT-4 RT-3.5 RS-3 RS-2 RT-4 RT-3.5 RT-3.5 RT-3.5 RT-3.5 RT-3.5 RT-3.5 RT-3.5 RT-4 RT-4 RT-4 RT-4 RT-4 RT-4 RT-4 RT-4 | 10 SOUTH CHICAGO 10 EAST SIDE 10 SOUTH CHICAGO | Unverified Partially Verified Verified Verified Unverified | 9/20/1969 - 11/30/1999 |
| 26-08-102-028-0000 26-05-101-042-0000 21-31-422-037-0000 21-31-422-039-0000 26-05-101-042-0000 21-31-422-039-0000 26-31-403-013-0000 26-05-310-018-0000 26-05-310-018-0000 26-05-101-008-0000 26-05-102-018-0000 26-05-102-018-0000 26-05-102-018-0000 26-05-102-018-0000 26-05-102-018-0000 26-05-103-0000 26-05-103-0000 26-05-103-0000 26-05-103-0000 26-05-103-0000 26-05-113-022-0000 26-05-113-023-0000 26-05-113-023-0000 26-05-113-028-0000 26-05-113-028-0000 26-05-113-028-0000 26-05-113-028-0000 26-05-113-028-0000 26-05-113-028-0000 26-06-218-038-0000 26-06-218-038-0000 26-06-311-048-0000 26-06-311-048-0000 26-06-413-040-0000 26-06-413-040-0000 26-06-413-040-0000 26-06-413-040-0000 26-06-413-040-0000 26-06-413-040-0000 26-06-413-040-0000 26-06-413-040-0000 26-07-164-007-00000 26-08-102-042-00000 26-08-102-042-00000 | 9812 S EWING AVE 9370 S BRANDON AVE 12609 S EXCHANGE AVE 3320 E 88TH ST 2814 E 87TH ST 2814 E 87TH ST 13435 S BRANDON AVE 9547 S EWING AVE 9027 S BURLEY AVE 9025 S MACKINAW AVE 3304 E 88TH ST 8845 S BURLEY AVE 8800 S BUFFALO AVE 8830 S BUFFALO AVE 8838 S BUFFALO AVE 8838 S BUFFALO AVE 8838 S BUFFALO AVE 8835 S BUFFALO AVE 8901 S BUFFALO AVE 8901 S BUFFALO AVE 8911 S BUFFALO AVE 8925 S BALTIMORE AVE 8930 S BURLEY AVE 9118 S MACKINAW AVE 9125 S MACKINAW AVE 9125 S BALTIMORE AVE 8912 S BURLEY AVE 9220 S BURLEY AVE 9220 S BURLEY AVE 9220 S BURLEY AVE | Owned by City | POS-2 RS-2 RS-2 RS-2 RS-2 RS-2 RS-3 RS-2 RT-4 C1-2 RS-3 RS-2 RT-4 RT-3.5 RT-3.5 RT-3.5 RT-3.5 RT-3.5 RT-3.5 RT-4 RS-2 RT-4 RM-5 RT-4 POS-2 RS-2 RS-3 RS-2 RT-4 RT-4 POS-2 RS-3 RS-2 RT-4 RT-4 POS-2 RS-3 RS-2 RS-3 RS-2 RT-4 RT-4 RT-4 RT-4 RT-4 RT-4 RT-4 RT-4 | 10 SOUTH CHICAGO 10 EAST SIDE 10 SOUTH CHICAGO | Unverified Partially Verified Verified Verified Unverified | 9/20/1969 - 11/30/1999 |
| 26-08-102-028-0000 26-06-419-028-0000 26-03-306-029-0000 26-05-101-042-0000 21-31-422-037-0000 21-31-422-037-0000 21-31-422-037-0000 26-05-310-018-0000 26-05-310-018-0000 26-05-101-008-0000 26-05-101-008-0000 26-05-102-038-0000 26-05-102-038-0000 26-05-102-038-0000 26-05-102-038-0000 26-05-102-038-0000 26-05-103-00000 26-05-108-001-00000 26-05-108-001-00000 26-05-108-001-00000 26-05-108-001-00000 26-05-108-001-00000 26-05-108-001-00000 26-05-108-001-00000 26-06-218-028-00000 26-06-218-028-00000 26-06-218-028-00000 26-06-311-0328-00000 26-06-311-0328-00000 26-06-311-038-00000 26-06-311-038-00000 26-06-311-038-00000 26-06-311-038-00000 26-06-311-038-000000 26-06-311-038-0000000000000000000000000000000 | 9812 S EWING AVE 9370 S BRANDON AVE 12609 S EXCHANGE AVE 3320 E 88TH ST 2814 E 87TH ST 12814 E 87TH ST 13435 S BRANDON AVE 9547 S EWING AVE 9027 S BURLEY AVE 9025 S MACKINAW AVE 3304 E 88TH ST 8805 S BURLEY AVE 8800 S BUFFALO AVE 8800 S BUFFALO AVE 8815 S BUFFALO AVE 8836 S BUFFALO AVE 8835 S BUFFALO AVE 8835 S BUFFALO AVE 8835 S BUFFALO AVE 8913 S BUFFALO AVE 8901 S BUFFALO AVE 8901 S BUFFALO AVE 8911 S BUFFALO AVE 8915 S BALTIMORE AVE 8930 S BURLEY AVE 9118 S MACKINAW AVE 3302 E 92ND ST 8910 S BALTIMORE AVE 1332 E MACKINAW AVE 3302 E 92ND ST 9316 S AVENUE L 2956 E 127TH ST 3312 E 1315T ST 3356 S AVENUE L 2956 E 127TH ST 3312 E 1315T ST 3356 S MUSKEGON AVE 8454 S BURLEY AVE 9120 S BURLEY AVE 9202 S BURLEY AVE 9202 S BURLEY AVE 9202 S BURLEY AVE 9202 S BURLEY AVE | Owned by City | POS-2 RS-2 RS-2 RS-2 RS-2 RS-2 RS-3 RS-2 RT-4 C1-2 RS-3 RS-2 RT-4 RT-3.5 | 10 SOUTH CHICAGO 10 EAST SIDE 10 SOUTH CHICAGO 10 SOUTH DEERING 10 EAST SIDE | Unverified Partially Verified Verified Verified Unverified Verified Verified Verified | 9/20/1969 - 11/30/1999 |
| 26-08-102-028-0000 26-06-419-028-0000 26-05-101-042-0000 21-31-422-037-0000 21-31-422-037-0000 21-31-422-039-0000 26-05-310-018-0000 26-05-310-018-0000 26-05-110-008-0000 26-05-101-035-0000 26-05-102-038-0000 26-05-102-038-0000 26-05-102-038-0000 26-05-102-038-0000 26-05-102-038-0000 26-05-103-0000 26-05-103-0000 26-05-103-0000 26-05-103-0000 26-05-103-0000 26-05-103-0000 26-05-103-0000 26-05-103-0000 26-05-103-0000 26-05-103-0000 26-05-103-0000 26-05-103-0000 26-05-13-023-0000 26-06-218-023-0000 26-06-218-025-0000 26-06-218-025-0000 26-06-218-025-0000 26-06-321-036-0000 26-06-31-036-0000 26-06-31-030-0000 26-06-413-030-0000 26-06-413-030-0000 26-06-413-030-0000 26-06-413-030-0000 26-06-413-040-0000 26-06-413-040-0000 26-06-413-040-0000 26-07-164-007-0000 26-08-110-008-0000 26-03-130-10-00000 26-03-131-042-00000 26-03-131-042-00000 26-03-110-008-0000 26-03-110-008-0000 26-03-111-008-0000 26-05-111-008-0000 | 9812 S EWING AVE 9370 S BRANDON AVE 12609 S EXCHANGE AVE 3320 E 88TH ST 2814 E 87TH ST 12814 E 87TH ST 13435 S BRANDON AVE 9547 S EWING AVE 9027 S BURLEY AVE 9025 S MACKINAW AVE 3304 E 88TH ST 8840 S BURLEY AVE 8800 S BUFFALO AVE 8800 S BUFFALO AVE 8815 S BUFFALO AVE 8836 S BUFFALO AVE 8836 S BUFFALO AVE 8835 S BUFFALO AVE 8835 S BUFFALO AVE 8815 S BUFFALO AVE 8901 S BUFFALO AVE 8901 S BUFFALO AVE 8901 S BUFFALO AVE 8918 S BUFFALO AVE 8918 S BUFFALO AVE 8918 S BUFFALO AVE 8910 S BUFFALO AVE 8910 S BUFFALO AVE 8915 S BALTIMORE AVE 1312 F MACKINAW AVE 1320 E 92ND ST 8910 S BALTIMORE AVE 1325 MACKINAW AVE 13312 E 131ST ST 1336 S AWUSKEGON AVE 8454 S BURLEY AVE 12056 E 127TH ST 1316 T SIST ST 1326 T SIST ST 1326 S SIST ST 1326 S SUBRLEY AVE 12020 S BURLEY AVE 12020 S GURLEY AVE 12010 S COMMERCIAL AVE 9888 S EWINIG AVE 12120 S COMMERCIAL AVE 9921 S EWINIG AVE 12120 S COMMERCIAL AVE | Owned by City | POS-2 RS-2 RS-2 RS-2 RS-2 RS-3 RS-2 RT-4 C1-2 RS-3 RS-2 RT-4 RT-3.5 RT-3 | 10 SOUTH CHICAGO 10 EAST SIDE 10 SOUTH CHICAGO 10 SOUTH DEERING 10 EAST SIDE 10 SOUTH DEERING 10 EAST SIDE 10 SOUTH CHICAGO | Unverified Partially Verified Verified Verified Unverified | 9/20/1969 - 11/30/1999 |
| 26-08-102-028-0000 26-06-419-028-0000 26-03-30-60-029-0000 26-31-01-042-0000 21-31-422-039-0000 26-31-01-042-0000 26-03-101-018-0000 26-03-101-018-0000 26-03-110-008-0000 26-03-110-008-0000 26-03-102-038-0000 26-03-102-038-0000 26-03-102-038-0000 26-03-102-038-0000 26-03-103-003-0000 26-03-103-003-0000 26-03-103-003-0000 26-03-103-003-0000 26-03-103-003-0000 26-03-103-003-0000 26-03-103-003-0000 26-03-103-003-0000 26-03-103-003-0000 26-03-103-003-0000 26-03-113-023-0000 26-03-113-023-0000 26-03-113-023-0000 26-03-113-023-0000 26-03-113-023-0000 26-03-123-036-0000 26-03-123-036-0000 26-03-123-036-0000 26-03-123-036-0000 26-03-13-04-033-0000 26-03-13-04-033-0000 26-03-13-04-033-0000 26-03-13-04-033-0000 26-03-13-04-033-0000 26-03-13-04-033-0000 26-03-13-04-030-0000 26-03-13-04-0000 26-03-13-04-0000 26-03-13-04-0000 26-03-13-04-0000 26-03-13-04-0000 26-03-13-04-0000 26-03-13-04-00000 26-03-13-04-00000 26-03-104-008-0000 26-03-104-008-0000 26-03-104-008-0000 26-03-104-008-0000 26-03-24-031-0000 | 9812 S EWING AVE 9370 S BRANDON AVE 12609 S EXCHANGE AVE 3320 E 88TH ST 2814 E 87TH ST 13435 S BRANDON AVE 9547 S EWING AVE 9027 S BURLEY AVE 9025 S MACKINAW AVE 3304 E 88TH ST 8840 S BURLEY AVE 8800 S BUFFALO AVE 8800 S BUFFALO AVE 8841 S BUFFALO AVE 8842 S BUFFALO AVE 8843 S BUFFALO AVE 8841 S BUFFALO AVE 8913 S BUFFALO AVE 9034 S BUFFALO AVE 9034 S BUFFALO AVE 8913 S BUFFALO AVE 8913 S BUFFALO AVE 8913 S BUFFALO AVE 8913 S BUFFALO AVE 8915 S BUFFALO AVE 9318 S BATIMORE AVE 9318 S MACKINAW AVE 9118 S MACKINAW AVE 9132 S MACKINAW AVE 9132 S BATIMORE AVE 8912 S BATIMORE AVE 8912 S BATIMORE AVE 8912 S BATIMORE AVE 10556 S AVENUE L 2956 E 127TH ST 3312 E 131ST ST 9336 S MUSKEGON AVE 8454 S BURLEY AVE 9220 S BURLEY AVE 10120 S COMMERCIAL AVE 9888 S EWING AVE 10120 S COMMERCIAL AVE 9888 S EWING AVE 10126 S CORMOMERCIAL AVE 9921 S EWING AVE 10260 S CARONDOLET AVE 2812 E 87TH ST 8739 S BUFFALO AVE | Owned by City Ow | POS-2 RS-2 RS-2 RS-2 RS-2 RS-2 RS-3 RS-2 RT-4 RT-3.5 RS-3 RS-3 RT-3.5 RT-3.5 RT-3.5 RT-3.5 RT-3.5 RT-3.5 RT-4 RT-4 RT-4 RT-4 RT-4 RT-4 RT-4 RT-4 | 10 SOUTH CHICAGO 10 EAST SIDE 10 SOUTH CHICAGO | Unverified Partially Verified Verified Verified Unverified | 9/20/1969 - 11/30/1999 |
| 26-08-102-028-0000 26-05-101-042-0000 21-31-422-037-0000 21-31-422-037-0000 21-31-422-039-0000 26-05-310-018-0000 26-05-310-018-0000 26-05-310-018-0000 26-05-310-018-0000 26-05-110-008-0000 26-05-102-018-0000 26-05-102-018-0000 26-05-102-018-0000 26-05-102-018-0000 26-05-102-018-0000 26-05-103-0010-0000 26-05-103-017-0000 26-05-103-017-0000 26-05-103-017-0000 26-05-113-028-0000 26-05-113-028-0000 26-05-113-028-0000 26-05-113-028-0000 26-05-113-028-0000 26-05-113-028-0000 26-05-113-028-0000 26-05-113-028-0000 26-06-218-05-0000 26-06-218-05-0000 26-06-311-0000 26-06-311-0000 26-06-311-0000 26-06-311-0000 26-06-311-0000 26-06-311-00000 26-06-311-00000 26-06-311-00000 26-06-413-040-0000 26-06-413-040-0000 26-06-413-040-0000 26-06-413-040-0000 26-06-410-008-0000 26-06-110-008-0000 26-31-10-110-00000 26-31-10-110-110-00000 26-06-225-011-0100000 26-06-225-011-00000 | 9812 S EWING AVE 9370 S BRANDON AVE 12609 S EXCHANGE AVE 3320 E 88TH ST 2814 E 87TH ST 12814 E 87TH ST 13435 S BRANDON AVE 9547 S EWING AVE 9027 S BURLEY AVE 9025 S MACKINAW AVE 3304 E 88TH ST 8845 S BURLEY AVE 8800 S BUFFALO AVE 8800 S BUFFALO AVE 8838 S BUFFALO AVE 8838 S BUFFALO AVE 8838 S BUFFALO AVE 8931 S BUFFALO AVE 8901 S BUFFALO AVE 8911 S BUFFALO AVE 8911 S BUFFALO AVE 8925 S BALTIMORE AVE 8930 S BURLEY AVE 118 S MACKINAW AVE 118 S MACKINAW AVE 118 S MACKINAW AVE 1292 S SALTIMORE AVE 8912 S BALTIMORE AVE 8912 S BALTIMORE AVE 8912 S BALTIMORE AVE 8912 S BUFFALO AVE 8913 S BUFFALO AVE 8912 S BURLEY AVE 10125 S GOMMERCIAL AVE 9921 S EWING AVE 10126 S COMMERCIAL AVE 9921 S EWING AVE 10126 S COMMERCIAL AVE 9921 S EWING AVE 12600 S CARONDOLET AVE 18739 S BUFFALO AVE 9040 S HOUSTON AVE | Owned by City Ow | POS-2 RS-2 RS-2 RS-2 RS-2 RS-2 RS-2 RT-4 C1-2 RS-3 RS-2 RT-4 RT-3.5 RT-3 | 10 SOUTH CHICAGO 10 EAST SIDE 10 SOUTH CHICAGO | Unverified Partially Verified Verified Verified Unverified | 9/20/1969 - 11/30/1999 |
| 26-08-102-028-0000 26-06-419-028-0000 26-03-306-029-0000 26-05-101-042-0000 21-31-422-037-0000 21-31-422-037-0000 21-31-422-039-0000 26-05-310-018-0000 26-05-310-018-0000 26-05-101-008-0000 26-05-101-008-0000 26-05-102-038-0000 26-05-102-038-0000 26-05-102-038-0000 26-05-102-038-0000 26-05-102-038-0000 26-05-103-0000 26-05-103-0000 26-05-103-0000 26-05-103-0000 26-05-103-0000 26-05-103-0000 26-05-103-0000 26-05-103-0000 26-05-103-0000 26-05-103-0000 26-05-103-0000 26-06-218-0000 26-06-218-0000 26-06-218-0000 26-06-312-0000 26-06-312-0000 26-06-313-0000 26-06-313-00000 26-06-31-00000 26-06-31-00000 26-06-31-00000 26-06-31-00000 26-06-31-00000 26-06-31-00000 26-06-31-00000 26-06-31-00000 26-06-413-00000 26-06-413-00000 26-06-413-00000 26-06-413-00000 26-06-413-00000 26-06-413-000000 26-06-413-000000 26-06-413-000000 26-06-110-000000000000000000000000000000 | 9812 S EWING AVE 9370 S BRANDON AVE 12609 S EXCHANGE AVE 3320 E 88TH ST 2814 E 87TH ST 12814 E 87TH ST 13435 S BRANDON AVE 9547 S EWING AVE 9027 S BURLEY AVE 9025 S MACKINAW AVE 3304 E 88TH ST 8805 S BURLEY AVE 8800 S BUFFALO AVE 8800 S BUFFALO AVE 8815 S BUFFALO AVE 8836 S BUFFALO AVE 8836 S BUFFALO AVE 8836 S BUFFALO AVE 8835 S BUFFALO AVE 8815 S BUFFALO AVE 8901 S BUFFALO AVE 8903 S BALTIMORE AVE 1325 MACKINAW AVE 1320 E 92ND ST 8910 S BALTIMORE AVE 10556 S AVENUE L 2956 E 127TH ST 3312 E 1315T ST 3365 S MUSKEGON AVE 8454 S BURLEY AVE 2006 E 93RD ST 9224 S BURLEY AVE 10120 S COMMERCIAL AVE 9888 S EWING AVE 10120 S COMMERCIAL AVE 9981 S EVINING AVE 12600 S CARONDOLET AVE 8812 E 87TH ST 8793 S BUFFALO AVE 9000 S BALTIMORE AVE | Owned by City | POS-2 RS-2 RS-2 RS-2 RS-2 RS-2 RS-3 RS-2 RT-4 RT-3.5 RS-3 RT-3.5 RT-4 RT-4 RT-4 RT-4 RT-4 RT-4 RT-4 RT-4 | 10 SOUTH CHICAGO 10 EAST SIDE 10 SOUTH CHICAGO | Unverified Partially Verified Verified Verified Unverified | 9/20/1969 - 11/30/1999 |
| 26-08-102-028-0000 26-05-101-042-0000 21-31-422-037-0000 21-31-422-037-0000 21-31-422-039-0000 26-05-101-042-0000 26-05-310-018-0000 26-05-310-018-0000 26-05-310-018-0000 26-05-310-018-0000 26-05-102-038-0000 26-05-102-038-0000 26-05-102-038-0000 26-05-102-038-0000 26-05-103-038-0000 26-05-103-038-0000 26-05-103-038-0000 26-05-103-038-0000 26-05-103-038-0000 26-05-103-038-0000 26-05-103-038-0000 26-05-103-038-0000 26-05-103-038-0000 26-05-103-038-0000 26-05-103-038-0000 26-05-103-038-0000 26-05-113-038-0000 26-05-113-038-0000 26-06-218-038-0000 26-06-218-038-0000 26-06-218-038-0000 26-06-313-038-0000 26-06-313-038-0000 26-06-313-038-0000 26-06-313-038-0000 26-06-313-038-0000 26-06-313-038-0000 26-06-413-038-0000 26-06-413-038-0000 26-06-413-038-0000 26-06-413-040-0000 26-06-413-040-0000 26-06-113-042-0000 26-07-164-008-0000 26-08-110-048-0000 26-08-110-048-0000 26-06-225-011-0000 26-06-225-011-0000 26-06-225-011-0000 26-06-215-010-010000 26-06-215-011-00000 26-06-215-011-00000 26-06-215-011-00000 26-06-215-011-00000 26-06-215-011-00000 26-06-215-011-00000 26-06-215-011-00000 26-06-111-0035-00000 | 9812 S EWING AVE 9370 S BRANDON AVE 12609 S EXCHANGE AVE 3320 E 88TH ST 2814 E 87TH ST 13435 S BRANDON AVE 9547 S EWING AVE 9027 S BURLEY AVE 9025 S MACKINAW AVE 3304 E 88TH ST 8840 S BURLEY AVE 8800 S BUFFALO AVE 8840 S BUFFALO AVE 8841 S BUFFALO AVE 8842 S BUFFALO AVE 8843 S BUFFALO AVE 8841 S BUFFALO AVE 8913 S BUFFALO AVE 8913 S BUFFALO AVE 8913 S BUFFALO AVE 8913 S BUFFALO AVE 8914 S BUFFALO AVE 8915 S BUFFALO AVE 8915 S BUFFALO AVE 8935 S BUFFALO AVE 8935 S BUFFALO AVE 8936 S BUFFALO AVE 8936 S BUFFALO AVE 8936 S BUFFALO AVE 8936 S BURLEY AVE 9118 S MACKINAW AVE 9132 S MACKINAW AVE 9132 S BALTIMORE AVE 8936 S BURLEY AVE 912 S BALTIMORE AVE 10556 S AVENUE L 2956 E 127TH ST 3312 E 1315T ST 9366 S MUSKEGON AVE 8454 S BURLEY AVE 9200 S BURLEY AVE 10120 S COMMERCIAL AVE 9888 S EWING AVE 10120 S COMMERCIAL AVE 9888 S EWING AVE 10120 S COMMERCIAL AVE 9813 S BOLTHOM AVE 10120 S COMMERCIAL AVE 9821 S EWING AVE 10120 S CARONDOLET AVE 2812 E 87TH ST 339 S BUFFALO AVE | Owned by City Ow | POS-2 RS-2 RS-2 RS-2 RS-2 RS-2 RS-3 RS-2 RT-4 RT-3.5 RS-3 RS-3 RT-3.5 RT-3.5 RT-3.5 RT-3.5 RT-3.5 RT-3.5 RT-4 RT-4 RT-4 RT-4 RT-4 RT-4 RT-4 RT-4 | 10 SOUTH CHICAGO 10 EAST SIDE 10 SOUTH CHICAGO | Unverified Partially Verified Verified Partially Verified Verified Unverified | 9/20/1969 - 11/30/1999 |
| 26-08-102-028-0000 26-05-101-042-0000 21-31-422-037-0000 21-31-422-039-0000 26-05-101-042-0000 21-31-422-039-0000 26-31-0018-0000 26-05-310-018-0000 26-05-310-018-0000 26-05-110-038-0000 26-05-110-038-0000 26-05-102-038-0000 26-05-102-038-0000 26-05-102-038-0000 26-05-103-038-0000 26-05-103-038-0000 26-05-103-038-0000 26-05-103-038-0000 26-05-103-038-0000 26-05-103-038-0000 26-05-103-038-0000 26-05-113-028-0000 26-05-113-028-0000 26-05-113-028-0000 26-05-113-028-0000 26-06-218-025-0000 26-06-218-025-0000 26-06-218-025-0000 26-06-321-038-0000 26-06-321-038-0000 26-06-321-038-0000 26-06-321-038-0000 26-06-321-038-0000 26-06-321-038-0000 26-06-321-038-0000 26-06-321-038-0000 26-06-413-038-0000 26-06-413-038-0000 26-06-413-039-0000 26-06-413-039-0000 26-06-413-039-0000 26-06-413-039-0000 26-06-413-039-0000 26-06-110-088-0000 26-06-110-1088-0000 26-06-224-031-0000 26-06-225-011-0106-00000 26-06-225-011-0106-00000 26-06-225-011-0106-00000 26-06-225-011-0106-00000 26-06-225-011-0106-00000 26-06-225-011-0106-00000 26-06-225-011-0106-00000 26-06-225-011-0106-00000 26-06-225-011-0106-00000 26-06-225-011-0106-00000 26-06-225-011-0106-00000 26-06-225-011-0106-00000 26-06-225-011-0106-00000 26-06-225-011-0106-00000 26-06-225-011-0106-00000 26-06-225-011-0106-00000 26-06-225-011-0000 26-06-225-011-0000 26-06-225-011-0000 26-06-225-011-0000 26-06-225-011-0000 26-06-225-011-0000 26-06-225-011-0000 26-06-225-011-0000 26-06-225-011-0000 26-06-225-011-0000 26-06-225-011-0000 26-06-225-011-0000 26-06-225-011-0000 26-06-225-011-0000 26-06-225-011-0000 26-06-225-011-0000 26-06-225-011-0000 | 9812 S EWING AVE 9370 S BRANDON AVE 12609 S EXCHANGE AVE 3320 E 88TH ST 2814 E 87TH ST 12814 E 87TH ST 12814 S TH ST 2814 E 87TH ST 13435 S BRANDON AVE 9547 S EWING AVE 9027 S BURLEY AVE 9025 S MACKINAW AVE 3036 E 88TH ST 8845 S BURLEY AVE 8800 S BUFFALO AVE 8800 S BUFFALO AVE 8838 S BUFFALO AVE 8838 S BUFFALO AVE 8838 S BUFFALO AVE 8838 S BUFFALO AVE 8931 S BUFFALO AVE 8901 S BUFFALO AVE 8901 S BUFFALO AVE 8910 S BUFFALO AVE 8910 S BUFFALO AVE 8930 S BALTIMORE AVE 8930 S BALTIMORE AVE 9303 S BALTIMORE AVE 9318 S MACKINAW AVE 1318 S MACKINAW AVE 1312 E 92ND ST 8910 S BALTIMORE AVE 8912 S BALTIMORE AVE 8912 S BALTIMORE AVE 8912 S BUFFALO AVE 9118 S MACKINAW AVE 1326 E 92ND ST 10256 E 127TH ST 13312 E 131ST ST 13326 E 93RD ST 1224 S BURLEY AVE 10120 S COMMERCIAL AVE 9921 S EWING AVE 10120 S COMMERCIAL AVE 9921 S EWING AVE 10260 S CARONDOLET AVE 2812 E 87TH ST 8739 S BUFFALO AVE 9040 S HOUSTON AVE 9000 S BALTIMORE AVE 1188 E 95TH ST 1338 E 915T ST 13326 E 88TH ST | Owned by City Ow | POS-2 RS-2 RS-2 RS-2 RS-2 RS-2 RS-3 RS-2 RT-4 C1-2 RS-3 RS-2 RT-4 RT-3.5 | 10 SOUTH CHICAGO 10 EAST SIDE 10 SOUTH CHICAGO | Unverified Partially Verified Verified Verified Unverified | 9/20/1969 - 11/30/1999 |
| 26-08-102-028-0000 26-06-119-028-0000 26-05-101-042-0000 21-31-422-037-0000 21-31-422-037-0000 21-31-422-039-0000 26-05-310-018-0000 26-05-310-018-0000 26-05-310-018-0000 26-05-110-008-0000 26-05-101-035-0000 26-05-102-038-0000 26-05-102-038-0000 26-05-102-038-0000 26-05-102-038-0000 26-05-103-017-0000 26-05-103-017-0000 26-05-103-017-0000 26-05-103-017-0000 26-05-103-017-0000 26-05-103-017-0000 26-05-103-017-0000 26-05-103-017-0000 26-05-103-017-0000 26-05-103-017-0000 26-06-218-02-0000 26-06-218-02-0000 26-06-218-02-0000 26-06-218-02-0000 26-06-312-04-0000 26-06-31-04-0000 26-06-31-04-0000 26-06-31-04-0000 26-06-413-03-0000 26-06-413-03-0000 26-06-413-03-0000 26-06-413-03-0000 26-06-413-03-0000 26-06-413-03-0000 26-06-413-03-0000 26-06-413-03-0000 26-06-413-03-0000 26-06-413-03-0000 26-06-413-03-0000 26-06-413-03-0000 26-06-413-03-0000 26-06-413-03-0000 26-06-110-008-0000 26-06-110-008-0000 26-06-110-008-0000 26-06-110-008-0000 26-06-110-008-0000 26-06-110-008-0000 26-06-110-0000 26-06-110-0000 26-06-110-0000 26-06-110-0000 26-06-110-0000 26-06-110-0000 26-06-110-0000 26-06-110-0000 26-06-110-0000 26-06-110-0000 26-06-110-0000 26-06-110-0000 26-06-110-0000 26-06-110-0000 26-06-110-0000 26-06-110-0000 26-06-110-0000 26-06-110-0000 26-06-110-0000 26-06-110-0000 26-06-110-0000 26-06-110-0000 26-06-110-0000 26-06-110-0000 26-06-110-0000 26-06-110-0000 26-06-110-0000 26-06-110-0000 26-06-110-0000 26-06-110-0000 26-06-110-0000 26-06-110-0000 26-06-110-0000 26-06-110-0000 26-06-110-0000 26-06-110-0000 26-06-110-0000 26-06-110-0000 26-06-110-0000 26-06-110-0000 26-06-110-0000 26-06-110-0000 26-06-110-0000 | 9812 S EWING AVE 9370 S BRANDON AVE 12609 S EXCHANGE AVE 3320 E 88TH ST 2814 E 87TH ST 12814 E 87TH ST 13435 S BRANDON AVE 9547 S EWING AVE 9027 S BURLEY AVE 9025 S MACKINAW AVE 3304 E 88TH ST 8805 S BURLEY AVE 8800 S BUFFALO AVE 8805 S BUFFALO AVE 8836 S BUFFALO AVE 8838 S BUFFALO AVE 8838 S BUFFALO AVE 8838 S BUFFALO AVE 8838 S BUFFALO AVE 8931 S BUFFALO AVE 8901 S BUFFALO AVE 8901 S BUFFALO AVE 8901 S BUFFALO AVE 8911 S BUFFALO AVE 8913 S BALTIMORE AVE 8930 S BURLEY AVE 9118 S MACKINAW AVE 3130 E 92ND ST 8910 S BALTIMORE AVE 1312 E 1315T ST 9356 S AVENUE L 2956 E 127TH ST 3312 E 1315T ST 9356 S MUSKEGON AVE 8454 S BURLEY AVE 10120 S COMMERCIAL AVE 9888 S EWING AVE 10120 S COMMERCIAL AVE 9898 S EWING AVE 10120 S COMMERCIAL AVE 9891 S EVINING AVE 12600 S CARONDOLET AVE 2812 E 87TH ST 3348 E 9TH ST 3348 E 91ST ST | Owned by City Ow | POS-2 RS-2 RS-2 RS-2 RS-2 RS-3 RS-2 RT-4 C1-2 RS-3 RS-2 RT-4 RT-3.5 RT-4 RT-4 RT-4 RS-2 RT-4 RT-4 POS-2 RS-2 RS-2 RT-4 RS-2 RT-4 RT-4 RT-4 RS-2 RT-4 RT-4 RT-4 RS-2 RT-4 RT-4 RT-4 RT-4 RT-4 RS-2 RT-4 RT-4 RT-4 RT-4 RS-2 RT-1 RS-2 R | 10 SOUTH CHICAGO 10 EAST SIDE 10 SOUTH CHICAGO | Unverified Partially Verified Verified Verified Unverified | 9/20/1969 - 11/30/1999 |
| 26-08-102-028-0000 26-05-101-042-0000 21-31-422-037-0000 21-31-422-039-0000 26-05-101-042-0000 21-31-422-039-0000 26-31-0018-0000 26-05-310-018-0000 26-05-310-018-0000 26-05-110-038-0000 26-05-110-038-0000 26-05-102-038-0000 26-05-102-038-0000 26-05-102-038-0000 26-05-103-038-0000 26-05-103-038-0000 26-05-103-038-0000 26-05-103-038-0000 26-05-103-038-0000 26-05-103-038-0000 26-05-103-038-0000 26-05-113-028-0000 26-05-113-028-0000 26-05-113-028-0000 26-05-113-028-0000 26-06-218-025-0000 26-06-218-025-0000 26-06-218-025-0000 26-06-321-038-0000 26-06-321-038-0000 26-06-321-038-0000 26-06-321-038-0000 26-06-321-038-0000 26-06-321-038-0000 26-06-321-038-0000 26-06-321-038-0000 26-06-413-038-0000 26-06-413-038-0000 26-06-413-039-0000 26-06-413-039-0000 26-06-413-039-0000 26-06-413-039-0000 26-06-413-039-0000 26-06-110-088-0000 26-06-110-1088-0000 26-06-224-031-0000 26-06-225-011-0106-00000 26-06-225-011-0106-00000 26-06-225-011-0106-00000 26-06-225-011-0106-00000 26-06-225-011-0106-00000 26-06-225-011-0106-00000 26-06-225-011-0106-00000 26-06-225-011-0106-00000 26-06-225-011-0106-00000 26-06-225-011-0106-00000 26-06-225-011-0106-00000 26-06-225-011-0106-00000 26-06-225-011-0106-00000 26-06-225-011-0106-00000 26-06-225-011-0106-00000 26-06-225-011-0106-00000 26-06-225-011-0000 26-06-225-011-0000 26-06-225-011-0000 26-06-225-011-0000 26-06-225-011-0000 26-06-225-011-0000 26-06-225-011-0000 26-06-225-011-0000 26-06-225-011-0000 26-06-225-011-0000 26-06-225-011-0000 26-06-225-011-0000 26-06-225-011-0000 26-06-225-011-0000 26-06-225-011-0000 26-06-225-011-0000 26-06-225-011-0000 | 9812 S EWING AVE 9370 S BRANDON AVE 12609 S EXCHANGE AVE 3320 E 88TH ST 2814 E 87TH ST 12814 E 87TH ST 12814 S TH ST 2814 E 87TH ST 13435 S BRANDON AVE 9547 S EWING AVE 9027 S BURLEY AVE 9025 S MACKINAW AVE 3036 E 88TH ST 8845 S BURLEY AVE 8800 S BUFFALO AVE 8800 S BUFFALO AVE 8838 S BUFFALO AVE 8838 S BUFFALO AVE 8838 S BUFFALO AVE 8838 S BUFFALO AVE 8931 S BUFFALO AVE 8901 S BUFFALO AVE 8901 S BUFFALO AVE 8910 S BUFFALO AVE 8910 S BUFFALO AVE 8930 S BALTIMORE AVE 8930 S BALTIMORE AVE 9303 S BALTIMORE AVE 9318 S MACKINAW AVE 1318 S MACKINAW AVE 1312 E 92ND ST 8910 S BALTIMORE AVE 8912 S BALTIMORE AVE 8912 S BALTIMORE AVE 8912 S BUFFALO AVE 9118 S MACKINAW AVE 1326 E 92ND ST 10256 E 127TH ST 13312 E 131ST ST 13326 E 93RD ST 1224 S BURLEY AVE 10120 S COMMERCIAL AVE 9921 S EWING AVE 10120 S COMMERCIAL AVE 9921 S EWING AVE 10260 S CARONDOLET AVE 2812 E 87TH ST 8739 S BUFFALO AVE 9040 S HOUSTON AVE 9000 S BALTIMORE AVE 1188 E 95TH ST 1338 E 915T ST 13326 E 88TH ST | Owned by City Ow | POS-2 RS-2 RS-2 RS-2 RS-2 RS-2 RS-3 RS-2 RT-4 C1-2 RS-3 RS-2 RT-4 RT-3.5 | 10 SOUTH CHICAGO 10 EAST SIDE 10 SOUTH CHICAGO | Unverified Partially Verified Verified Verified Unverified | 9/20/1969 - 11/30/1999 |
| 26-08-102-028-0000 26-06-119-028-0000 26-03-306-029-0000 26-05-101-042-0000 21-31-422-037-0000 21-31-422-037-0000 21-31-422-039-0000 26-05-310-018-0000 26-05-310-018-0000 26-05-110-008-0000 26-05-101-035-0000 26-05-102-038-0000 26-05-102-038-0000 26-05-102-038-0000 26-05-103-007-0000 26-05-103-007-0000 26-05-103-007-0000 26-05-103-007-0000 26-05-103-007-0000 26-05-103-007-0000 26-05-103-007-0000 26-05-103-007-0000 26-05-103-007-0000 26-05-103-007-0000 26-05-103-007-0000 26-05-113-002-0000 26-05-113-002-0000 26-05-113-002-0000 26-05-113-002-0000 26-06-218-002-0000 26-06-218-002-0000 26-06-218-002-0000 26-06-312-0000 26-06-312-00000 26-06-312-00000 26-06-413-00000 26-06-413-00000 26-06-413-000000 26-06-413-00000 26-06-413-00000 26-06-413-00000 26-06-413-000000 26-06-100000 26-06-100000 26-06-100000 26-06-100000 26-06-100000 26-06-110-00000 26-06-110-00000 26-06-110-00000 26-05-110-00000 26-05-110-00000 26-05-110-00000 26-05-110-00000 26-05-110-00000 26-05-110-00000 26-05-110-00000 26-05-110-00000 26-05-110-00000 26-05-110-000000 26-05-110-000000 26-05-110-000000 26-05-110-0000000 26-05-110-0000000000000000000000000000000 | 9812 S EWING AVE 9370 S BRANDON AVE 12609 S EXCHANGE AVE 3320 E 88TH ST 2814 E 87TH ST 12814 E 87TH ST 13815 S BRANDON AVE 9547 S EWING AVE 9027 S BURLEY AVE 9025 S MACKINAW AVE 3304 E 88TH ST 8804 S BURLEY AVE 8800 S BUFFALO AVE 8805 S BUFFALO AVE 8836 S BUFFALO AVE 8838 S BUFFALO AVE 8838 S BUFFALO AVE 8831 S BUFFALO AVE 8831 S BUFFALO AVE 8815 S BUFFALO AVE 8910 S BUFFALO AVE 8910 S BUFFALO AVE 8910 S BUFFALO AVE 118 S MACKINAW AVE 118 S BUFFALO AVE 118 S BUFFALO AVE 118 S S EVINIOR AVE 118 S S EVINIOR AVE 118 S S EVINIOR AVE 118 S S EWING AVE 118 S S BUFFALO AVE 118 S S BUFFALO AVE 118 S S S BUFFALO AVE 118 S S S BUFFALO AVE 118 S S S S S S S S S S S S S S S S S S | Owned by City Ow | POS-2 RS-2 RS-2 RS-2 RS-2 RS-3 RS-2 RT-4 C1-2 RS-3 RS-2 RT-4 RT-3.5 RT-3.5 RT-3.5 RT-3.5 RT-3.5 RT-3.5 RT-3.5 RT-4 RT-4 RT-4 RT-4 RT-4 RT-4 RT-4 RT-4 | 10 SOUTH CHICAGO 10 EAST SIDE 10 SOUTH CHICAGO | Unverified Partially Verified Verified Verified Unverified | 9/20/1969 - 11/30/1999 |
| 26-08-102-028-0000 26-05-101-042-0000 21-31-422-037-0000 21-31-422-037-0000 21-31-422-039-0000 26-05-310-018-0000 26-05-310-018-0000 26-05-310-018-0000 26-05-110-008-0000 26-05-102-018-0000 26-05-102-018-0000 26-05-102-018-0000 26-05-102-038-0000 26-05-102-038-0000 26-05-102-038-0000 26-05-103-0000 26-05-103-0000 26-05-103-0000 26-05-103-0000 26-05-103-0000 26-05-103-0000 26-05-103-0000 26-05-103-0000 26-05-103-0000 26-05-113-028-0000 26-05-113-028-0000 26-06-218-025-0000 26-06-218-025-0000 26-06-218-025-0000 26-06-321-036-0000 26-06-321-036-0000 26-06-321-036-0000 26-06-321-036-0000 26-06-313-0000 26-06-313-0000 26-06-313-0000 26-06-313-0000 26-06-313-0000 26-06-313-0000 26-06-313-0000 26-06-113-028-0000 26-06-113-028-0000 26-06-113-028-0000 26-06-113-028-0000 26-05-110-048-0000 26-05-110-048-0000 26-05-110-110-0000 26-05-110-110-00000 26-05-110-015-00000 26-05-110-015-00000 26-05-110-015-00000 26-05-110-015-00000 26-05-110-015-00000 26-05-110-015-00000 26-05-110-015-00000 26-05-110-015-00000 26-05-110-015-00000 26-05-110-015-00000 26-05-110-015-00000 26-05-110-015-00000 26-05-110-015-00000 26-05-110-015-00000 26-05-110-015-00000 26-05-110-015-00000 26-05-110-015-00000 26-05-110-015-00000 26-05-110-015-00000 26-05-110-015-00000 26-05-110-015-00000 26-05-110-015-00000 26-05-110-015-00000 26-05-110-015-00000 26-05-110-015-00000 26-05-110-015-00000 26-05-110-015-00000 26-05-110-015-00000 26-05-110-015-00000 26-05-110-015-00000 26-05-110-015-00000 26-05-110-015-00000 26-05-110-015-00000 26-05-110-015-00000 26-05-110-015-00000 26-05-110-015-00000 26-05-110-015-00000 26-05-110-015-00000 26-05-110-015-00000 26-05-110-015-00000 26-05-110-015-00000 26-05-110-015-00000 26-05-110-015-00000 26-05-110-015-00000 26-05-110-015-00000 26-05-110-015-00000 | 9812 S EWING AVE 9370 S BRANDON AVE 12609 S EXCHANGE AVE 3320 E 88TH ST 2814 E 87TH ST 12814 E 87TH ST 12814 S STH ST 12814 S STH ST 12814 S S BRANDON AVE 9547 S EWING AVE 9027 S BURLEY AVE 9025 S MACKINAW AVE 3304 E 88TH ST 8845 S BURLEY AVE 8800 S BUFFALO AVE 8800 S BUFFALO AVE 8838 S BUFFALO AVE 8838 S BUFFALO AVE 8838 S BUFFALO AVE 8838 S BUFFALO AVE 8931 S BUFFALO AVE 8901 S BUFFALO AVE 8901 S BUFFALO AVE 8901 S BUFFALO AVE 8910 S BUFFALO AVE 8931 S BUFFALO AVE 9318 S MACKINAW AVE 118 S MACKINAW AVE 118 S MACKINAW AVE 12926 E 127TH ST 3312 E 131ST ST 3356 S AWUSKEGON AVE 8454 S BURLEY AVE 1205 S OMMERCIAL AVE 9828 S EWING AVE 1200 S COMMERCIAL AVE 9821 S EWING AVE 1200 S COMMERCIAL AVE 9921 S EWING AVE 1200 S COMMERCIAL AVE 9921 S EWING AVE 1200 S CARONDOLET AVE 2812 E 87TH ST 3739 S BUFFALO AVE 9040 S HOUSTON AVE 9040 S HOUSTON AVE 9040 S HOUSTON AVE 9138 E 95TH ST 3348 E 91ST ST 3348 E 91ST ST 3348 E 91ST ST 3316 E 8BITH ST 8816 S BUFFALO AVE 840 S BUFFALO AVE 840 S BUFFALO AVE 840 S BUFFALO AVE | Owned by City Ow | POS-2 RS-2 RS-2 RS-2 RS-2 RS-2 RS-3 RS-2 RT-4 C1-2 RS-3 RS-2 RT-4 RT-3.5 | 10 SOUTH CHICAGO 10 EAST SIDE 10 SOUTH CHICAGO | Unverified Partially Verified Verified Verified Unverified | 9/20/1969 - 11/30/1999 |

| 26-05-113-038-0000 | 3314 E 92ND ST | Owned by City - | RM-5 | 10 SOUTH CHICAGO | Unverified | - |
|------------------------------------------|---------------------------------------------|------------------------------------|-----------------|--------------------------------------|--------------------------|--------------|
| 26-05-105-023-0000 | 8957 S BUFFALO AVE | Owned by City - | RT-3.5 | 10 SOUTH CHICAGO | Unverified | - |
| 26-06-216-041-0000 | 8924 S COMMERCIAL AVE | Owned by City - Owned by City - | B1-2 | 10 SOUTH CHICAGO | Unverified | - |
| 26-08-313-020-0000 21-32-201-024-0000 | 10353 S AVENUE L 8308 S BUFFALO AVE | Owned by City - Owned by City - | RS-3 RT-4 | 10 EAST SIDE 10 SOUTH CHICAGO | Unverified Unverified | |
| 21-32-201-024-0000 | 8335 S BUFFALO AVE | Owned by City - | RT-4 | 10 SOUTH CHICAGO | Unverified | |
| 21-32-204-029-0000 | 8412 S BURLEY AVE | Owned by City - | RT-4 | 10 SOUTH CHICAGO | Unverified | _ |
| 21-32-208-006-0000 | 8517 S BRANDON AVE | Owned by City - | B2-2 | 10 SOUTH CHICAGO | Unverified | _ |
| 26-06-220-001-0000 | 8927 S BRANDON AVE | Owned by City - | RT-4 | 10 SOUTH CHICAGO | Partially Verified | 12/17/1969 - |
| 26-05-105-011-0000 | 8927 S BUFFALO AVE | Owned by City - | RT-3.5 | 10 SOUTH CHICAGO | Verified | 6/19/2002 - |
| 21-31-408-038-0000 | 8409 S BAKER AVE | Owned by City - | RT-4A | 10 SOUTH CHICAGO | Unverified | - |
| 26-06-225-014-0000 | 9008 S BALTIMORE AVE | Owned by City - | RT-4 | 10 SOUTH CHICAGO | Unverified | |
| 26-06-225-015-0000 | 9010 S BALTIMORE AVE | Owned by City - | RT-4 | 10 SOUTH CHICAGO | Unverified | |
| 26-05-310-019-0000 | 9549 S EWING AVE | Owned by City - | C1-2 | 10 EAST SIDE | Unverified | |
| 26-05-108-006-0000 | 9013 S BURLEY AVE | Owned by City - | RS-3 | 10 SOUTH CHICAGO | Unverified | - |
| 26-05-108-010-0000 | 9023 S BURLEY AVE | Owned by City - | RS-3 | 10 SOUTH CHICAGO | Unverified | - |
| 26-05-108-016-0000 | 9039 S BURLEY AVE | Owned by City - | RS-3 | 10 SOUTH CHICAGO | Unverified | |
| 26-06-203-036-0000 26-05-102-037-0000 | 8734 S HOUSTON AVE 8836 S BUFFALO AVE | Owned by City - Owned by City - | RS-3 RT-3.5 | 10 SOUTH CHICAGO 10 SOUTH CHICAGO | Unverified Unverified | - |
| 26-05-102-037-0000 | 3304 E 91ST ST | Owned by City - | RS-2 | 10 SOUTH CHICAGO | Unverified | - |
| 26-05-105-025-0000 | 8911 S BUFFALO AVE | Owned by City - | RT-3.5 | 10 SOUTH CHICAGO | Unverified | |
| 26-06-220-022-0000 | 8904 S BURLEY AVE | Owned by City - | RS-2 | 10 SOUTH CHICAGO | Unverified | _ |
| 26-05-113-030-0000 | 9138 S MACKINAW AVE | Owned by City - | RM-5 | 10 SOUTH CHICAGO | Unverified | |
| 26-05-105-022-0000 | 8955 S BUFFALO AVE | Owned by City - | RT-3.5 | 10 SOUTH CHICAGO | Unverified | |
| 26-06-211-004-0000 | 8809 S HOUSTON AVE | Owned by City - | RS-3 | 10 SOUTH CHICAGO | Unverified | - |
| 26-05-308-031-0000 | 9542 S AVENUE L | Owned by City - | RS-3 | 10 EAST SIDE | Unverified | |
| 26-08-328-044-0000 | 10558 S AVENUE L | Owned by City - | POS-2 | 10 EAST SIDE | Unverified | |
| 26-08-327-025-0000 | 10510 S AVENUE M | Owned by City - | RS-3 | 10 EAST SIDE | Verified | 4/1/2008 - |
| 26-30-305-017-0000 | 12616 S EXCHANGE AVE | Owned by City - | RS-2 | 10 SOUTH DEERING | Unverified | |
| 26-31-225-030-0000 | 13320 S BRANDON AVE | Owned by City - | B3-1 | 10 HEGEWISCH | Unverified | - |
| 21-32-208-002-0000 | 8503 S BRANDON AVE | Owned by City - | B2-2 | 10 SOUTH CHICAGO | Unverified | - |
| 26-06-413-035-0000 | 3218 E 93RD ST | Owned by City - | B2-2 | 10 SOUTH CHICAGO | Unverified | |
| 26-08-109-009-0000 21-31-428-005-0000 | 9916 S EWING AVE 8613 S BALTIMORE AVE | Owned by City - | B3-1 RS-3 | 10 EAST SIDE | Unverified Unverified | - |
| 25-13-206-006-0000 | 10713 S HOXIE AVE | Owned by City - | RS-3 | 10 SOUTH CHICAGO 10 SOUTH DEERING | Unverified | - |
| 26-08-102-027-0000 | 9810 S EWING AVE | Owned by City - Owned by City - | RS-3 | 10 EAST SIDE | Unverified | |
| 26-18-100-018-0000 | 10600 S TORRENCE AVE | Owned by City - | B3-1 | 10 SOUTH DEERING | Unverified | |
| 26-06-419-026-0000 | 9366 S BRANDON AVE | Owned by City - | RS-2 | 10 SOUTH CHICAGO | Partially Verified | |
| 26-06-406-018-0000 | 9118 S BURLEY AVE | Owned by City - | RS-2 | 10 SOUTH CHICAGO | Verified | 7/31/1992 - |
| 26-06-209-037-0000 | 8848 S COMMERCIAL AVE | Owned by City - | B3-2 | 10 SOUTH CHICAGO | Verified | 10/14/1999 - |
| 26-07-161-015-0000 | 10035 S COMMERCIAL AVE | Owned by City - | RS-2 | 10 SOUTH DEERING | Verified | 7/9/2002 - |
| 26-06-412-014-0000 | 9216 S BRANDON AVE | Owned by City - | RS-3 | 10 SOUTH CHICAGO | Verified | 7/19/2002 - |
| 26-05-112-010-0000 | 9121 S BURLEY AVE | Owned by City - | RS-2 | 10 SOUTH CHICAGO | Unverified | |
| 21-31-408-041-0000 | 8419 S BAKER AVE | Owned by City - | RT-4A | 10 SOUTH CHICAGO | Unverified | |
| 21-31-422-040-0000 | 2822 E 87TH ST | Owned by City - | B3-2 | 10 SOUTH CHICAGO | Unverified | |
| 26-05-200-011-0000 | 9001 S LAKE SHORE DR | Owned by City - | B2-3 | 10 SOUTH CHICAGO | Unverified | |
| 26-05-108-007-0000 | 9017 S BURLEY AVE | Owned by City - | RS-3 | 10 SOUTH CHICAGO | Unverified | - |
| 26-05-101-041-0000 | 3318 E 88TH ST | Owned by City - | RS-2 | 10 SOUTH CHICAGO | Verified | 7/10/2002 - |
| 26-05-102-032-0000 | 8822 S BUFFALO AVE | Owned by City - | RT-3.5 | 10 SOUTH CHICAGO | Unverified | - |
| 26-06-201-010-0000 26-05-102-040-0000 | 8725 S ESCANABA AVE 8842 S BUFFALO AVE | Owned by City - Owned by City - | RT-4 RT-3.5 | 10 SOUTH CHICAGO 10 SOUTH CHICAGO | Unverified Unverified | - |
| 26-05-108-033-0000 | 9038 S BUFFALO AVE | Owned by City - | RS-3 | 10 SOUTH CHICAGO | Unverified | |
| 26-06-210-010-0000 | 8827 S COMMERCIAL AVE | Owned by City - | B1-2 | 10 SOUTH CHICAGO | Unverified | |
| 26-05-105-018-0000 | 8943 S BUFFALO AVE | Owned by City - | RT-3.5 | 10 SOUTH CHICAGO | Unverified | _ |
| 26-06-219-004-0000 | 8921 S BALTIMORE AVE | Owned by City - | RT-4 | 10 SOUTH CHICAGO | Unverified | _ |
| 26-06-220-016-0000 | 8941 S BRANDON AVE | Owned by City - | RT-4 | 10 SOUTH CHICAGO | Unverified | |
| 26-06-220-017-0000 | 8943 S BRANDON AVE | Owned by City - | RT-4 | 10 SOUTH CHICAGO | Unverified | |
| 26-05-113-006-0000 | 3319 E 91ST ST | Owned by City - | RS-2 | 10 SOUTH CHICAGO | Unverified | = = |
| 26-05-113-026-0000 | 9128 S MACKINAW AVE | Owned by City - | RT-4 | 10 SOUTH CHICAGO | Unverified | |
| 26-05-113-034-0000 | 3306 E 92ND ST | Owned by City - | RM-5 | 10 SOUTH CHICAGO | Unverified | |
| 26-05-113-039-0000 | 3316 E 92ND ST | Owned by City - | RM-5 | 10 SOUTH CHICAGO | Unverified | |
| 26-06-218-024-0000 | 8908 S BALTIMORE AVE | Owned by City - | RT-4 | 10 SOUTH CHICAGO | Unverified | - |
| 26-18-211-009-0000 | 10821 S BURLEY AVE | Owned by City - | M1-2 | 10 EAST SIDE | Unverified | |
| 21-32-201-016-0000 26-30-307-009-0000 | 8351 S BURLEY AVE 12633 S COMMERCIAL AVE | Owned by City - Owned by City - | RT-4 RS-2 | 10 SOUTH CHICAGO 10 SOUTH DEERING | Unverified Unverified | - |
| 21-32-208-007-0000 | 8517 S BRANDON AVE | Owned by City - | B2-2 | 10 SOUTH CHICAGO | Unverified | |
| 26-06-413-004-0000 | 3211 E 92ND ST | Owned by City - | RS-2 | 10 SOUTH CHICAGO | Unverified | |
| 26-06-412-004-0000 | 3109 E 92ND ST | Owned by City - | C1-2 | 10 SOUTH CHICAGO | Unverified | |
| 26-05-113-042-0000 | 3316 E 92ND ST | Owned by City - | RM-5 | 10 SOUTH CHICAGO | Verified | 10/24/2000 - |
| 21-32-208-030-0000 | 8556 S BURLEY AVE | Owned by City - | RT-4 | 10 SOUTH CHICAGO | Verified | 10/30/2000 - |
| 26-08-110-009-0000 | 9925 S EWING AVE | Owned by City - | B3-1 | 10 EAST SIDE | Verified | 10/6/2015 - |
| 26-05-102-027-0000 | 8810 S BUFFALO AVE | Owned by City - | RT-3.5 | 10 SOUTH CHICAGO | Partially Verified | |
| 21-31-407-001-0000 | 3015 E 83RD PL | Owned by City - | RS-3 | 10 SOUTH CHICAGO | Unverified | - |
| 21-31-408-036-0000 | 8401 S BAKER AVE | Owned by City - | RT-4A | 10 SOUTH CHICAGO | Unverified | - |
| 21-31-408-042-0000 | 8421 S BAKER AVE | Owned by City - | RT-4A | 10 SOUTH CHICAGO | Unverified | - |
| 21-31-408-045-0000 | 8425 S BAKER AVE | Owned by City - | RT-4A | 10 SOUTH CHICAGO 10 SOUTH CHICAGO | Unverified Unverified | - |
| 21-31-415-002-0000 26-05-102-030-0000 | 8404 S BAKER AVE 8818 S BUFFALO AVE | Owned by City - Owned by City - | RT-4A RT-3.5 | 10 SOUTH CHICAGO | Unverified | - |
| 26-05-102-030-0000 | 8820 S BUFFALO AVE | Owned by City - | RT-3.5 | 10 SOUTH CHICAGO | Unverified | - |
| 26-06-203-007-0000 | 8717 S COMMERCIAL AVE | Owned by City - | B1-2 | 10 SOUTH CHICAGO | Unverified | - |
| 26-05-109-012-0000 | 9033 S BUFFALO AVE | Owned by City - | RS-2 | 10 SOUTH CHICAGO | Unverified | _ |
| 26-05-109-019-0000 | 9006 S MACKINAW AVE | Owned by City - | RS-2 | 10 SOUTH CHICAGO | Unverified | - |
| 26-05-109-031-0000 | 3308 E 91ST ST | Owned by City - | RS-2 | 10 SOUTH CHICAGO | Unverified | - |
| 26-05-109-035-0000 | 3316 E 91ST ST | Owned by City - | RS-2 | 10 SOUTH CHICAGO | Unverified | - |
| 26-05-102-045-0000 | 8854 S BUFFALO AVE | Owned by City - | RT-3.5 | 10 SOUTH CHICAGO | Unverified | |
| 26-05-103-020-0000 | 8849 S BUFFALO AVE | Owned by City - | RT-3.5 | 10 SOUTH CHICAGO | Unverified | - |
| 26-05-105-014-0000 | 8933 S BUFFALO AVE | Owned by City - | RT-3.5 | 10 SOUTH CHICAGO | Unverified | - |
| 26-05-105-015-0000 | 8935 S BUFFALO AVE | Owned by City - | RT-3.5 | 10 SOUTH CHICAGO | Unverified | - |
| 26-06-219-005-0000 26-05-100-004-0000 | 8923 S BALTIMORE AVE 8717 S BURLEY AVE | Owned by City - Owned by City - | RT-4 RT-4 | 10 SOUTH CHICAGO 10 SOUTH CHICAGO | Unverified Unverified | - |
| 26-05-100-004-0000 | 10729 S BUFFALO AVE | Owned by City - | RS-2 | 10 EAST SIDE | Unverified | - |
| 21-32-204-039-0000 | 8438 S BURLEY AVE | Owned by City - | RS-2 RT-4 | 10 SOUTH CHICAGO | Unverified | - |
| 21-32-205-003-0000 | 8405 S BURLEY AVE | Owned by City - | RT-4 | 10 SOUTH CHICAGO | Unverified | - |
| 21-32-208-024-0000 | 8540 S BURLEY AVE | Owned by City - | RT-4 | 10 SOUTH CHICAGO | Unverified | _ |
| 26-06-412-025-0000 | 9242 S BRANDON AVE | Owned by City - | RS-3 | 10 SOUTH CHICAGO | Unverified | - |
| 21-31-428-002-0000 | 8605 S BALTIMORE AVE | Owned by City - | RS-3 | 10 SOUTH CHICAGO | Unverified | - |
| 25-13-206-005-0000 | 10711 S HOXIE AVE | Owned by City - | RS-3 | 10 SOUTH DEERING | Unverified | - |
| 26-06-211-003-0000 | 8807 S HOUSTON AVE | Owned by City - | B3-2 | 10 SOUTH CHICAGO | Partially Verified | |
| 26-05-105-037-0000 | 8934 S MACKINAW AVE | Owned by City - | RS-2 | 10 SOUTH CHICAGO | Unverified | - |
| 26-06-413-036-0000 | 3220 E 93RD ST | Owned by City - | B2-2 | 10 SOUTH CHICAGO | Partially Verified | - |
| 26-05-106-008-0000 | 8923 S MACKINAW AVE | Owned by City - | RS-2 | 10 SOUTH CHICAGO | Partially Verified | - |
| | | | | | | |

| 26-05-113-031-0000 | 9142 S MACKINAW AVE | Owned by City - | RM-5 | 10 SOUTH CHICAGO | Unverified | - | _ |
|-------------------------------------------------------------------------------------------------------------------------------------------------------------------------------------------------------------------------------------------------------------------------------------------------------------------------------------------------------------------------------------------------------------------------------------------------------------------------------------------------------------------------------------------------------------------------------------------------------------------------------------------------------------------------------------------------------------------------------------------------------------------------------------------------------------------------------------------------------------------------------------------------------------------------------------------------------------------------------------------------------------------------------------------------------------------------------------------------------------------------------------------------------------------------------------------------------------------------------------------------------------------------------------------------------------------------------------------------------------------------------------------------------------------------------------------------------------------------------------------------------------------------------------------------------------------------------------------------------------------------------------------------------------------------------------------------------------------|-------------------------------------------------------------------------------------------------------------------------------------------------------------------------------------------------------------------------------------------------------------------------------------------------------------------------------------------------------------------------------------------------------------------------------------------------------------------------------------------------------------------------------------------------------------------------------------------------------------------------------------------------------------------------------------------------------------------------------------------------------------------------------------------------------------------------------------------------------------------------------------------------------------------------------------------------------------------------------------------------------------------------------------------------------------------------------------------------------------------------------------------------------------------------------------------------------------------------------------------------------------------------------------------------------------------------------------------------------------------------------------------------------------------------------------------------------------------------------------------------------------------------------------------------------------------------------------------------------------------------------------------------------------------------------------------------------------------------------------------------------------------------------------------------------------------------------------------------------------------------------------------------------------------------------------------------------------------|--------------------------------------------------------------------------------------------------------------------------------------------------------------------------------------------------------------------------------------------------------------------------------------------------------------------------------------------------------------------------------------------------------------------------------------------------------------------------------------------------------------------------------------------------------------------------------------------------------------------------------------------------------------------------------------------------------------------------------------------------------------------------------------------------------------------------------------------------------------------------------------------------------------------------------------------------------------------------------------------------------------------------------------------------------------------------------------------------------------------------------------------------------------------------------------------------------------------------------------------------------------------------------------------------------------------------------------------------------------------------------------------------------------------------------------------------------------------------------------------------------------------------------------------------------------------------------------------------------------------------------------------------------------------------------------------------------------------------------------------------------------------------------------------------------------------------------------------------------------------------------------------------------------------------------------------------------------------------------------------------------------------------------------------------------------------------------------------------------------------------------|----------------------------------------------------------------------------------------------------------------------------------------------------------------------------------------------------------------------------------------------------------------------------------------------------------------------------------------------------------------------------------------------------------------------------------------------------------------------------------------------------------------------------------------------------------------------------------------------------------------------------------------------------------------------------------------------------------------------------------------------|--------------------------------------------------------------------------------------------------------------------------------------------------------------------------------------------------------------------------------------------------------------------------------------------------------------------------------------------------------------------------------------------------------------------------------------------------------------------------------------------------------------------------------------------------------------------------------------------------------------------------------------------------------------------------------------------------------------------------------------------------------------------------------------------------------------------------------------------------------------------------------------------------------------------------------------------------------------------------------------------------------------------------------------------------------------------------------------------------------------------------------------------------------------------------------------------------------------------------------------------------------------------------------------------------------------------------------------------------------------------------------------------------------------------------------------------------------------------------------------------------------------------------------------------------------------------------------------------------------------------------------------------------------------------------------------------------------------------------------------------------------------------------------------------------------------------------------------------------------------------------------------------------------------------------------------------------------------------------------------------------------------------------------------------------------------------------------------------------------------------------------|----------------------------------------------------------------------------------------------------------------------------------------------------------------------------------------------------------------------------------------------------------------------------------------------------------------------------------------------------------------------------------------------------------------------------------------------------------------------------------------------------------------------------------------------------------------------------------------------------------------------------------------------------------------------------------------------------------------------------------------------------------------------------------------------------------------------------------------------------------------------------------------------------------------------------------------------------------------------------------------------------------------------------------------------------------|---|---|
| 26-30-306-026-0000 | 2954 E 127TH ST | Owned by City - | RS-2 | 10 SOUTH DEERING | Partially Verified | - | - |
| 26-05-102-008-0000 | 8819 S BURLEY AVE | Owned by City - | RT-4 | 10 SOUTH CHICAGO | Unverified | - | - |
| 26-05-107-041-0000 | 8948 S LAKE SHORE DR | Owned by City - | RS-2 | 10 SOUTH CHICAGO | Partially Verified | - | - |
| 26-06-220-046-0000 | 3200 E 90TH ST | Owned by City - | RT-4 | 10 SOUTH CHICAGO | Unverified | - | - |
| 26-05-101-039-0000 | 3312 E 88TH ST | Owned by City - | RS-2 | 10 SOUTH CHICAGO | Partially Verified | - | - |
| 21-32-202-023-0000 | 8355 S BUFFALO AVE | Owned by City - | RT-4 | 10 SOUTH CHICAGO | Partially Verified | - | - |
| 26-19-206-001-0000 | 11701 S BURLEY AVE | Owned by City - | PMD 6 | 10 HEGEWISCH 10 SOUTH CHICAGO | Unverified | = | - |
| 21-32-205-038-0000 | 8440 S BUFFALO AVE 9246 S BALTIMORE AVE | Owned by City - | RT-4 | 10 SOUTH CHICAGO 10 SOUTH CHICAGO | Unverified Unverified | - | - |
| 26-06-411-044-0000 26-05-105-038-0000 | 8936 S MACKINAW AVE | Owned by City - Owned by City - | M1-2 RS-2 | 10 SOUTH CHICAGO 10 SOUTH CHICAGO | Unverified | - | - |
| 21-31-423-040-0000 | 2848 E 87TH ST | Owned by City - | B3-2 | 10 SOUTH CHICAGO | Unverified | | - |
| 26-07-164-004-0000 | 10110 S COMMERCIAL AVE | Owned by City - | RS-2 | 10 SOUTH DEERING | Unverified | = | _ |
| 26-05-103-027-0000 | 8808 S MACKINAW AVE | Owned by City - | RS-2 | 10 SOUTH CHICAGO | Unverified | - | _ |
| 21-31-415-003-0000 | 8406 S BAKER AVE | Owned by City - | RT-4A | 10 SOUTH CHICAGO | Partially Verified | - | _ |
| 26-18-211-005-0000 | 10811 S BURLEY AVE | Owned by City - | M1-2 | 10 EAST SIDE | Unverified | - | _ |
| 26-05-100-005-0000 | 8721 S BURLEY AVE | Owned by City - | RT-4 | 10 SOUTH CHICAGO | Unverified | - | - |
| 26-08-109-001-0000 | 9901 S AVENUE L | Owned by City - | RS-3 | 10 EAST SIDE | Unverified | - | - |
| 26-07-164-003-0000 | 10108 S COMMERCIAL AVE | Owned by City - | RS-2 | 10 SOUTH DEERING | Unverified | - | - |
| 26-05-101-040-0000 | 3314 E 88TH ST | Owned by City - | RS-2 | 10 SOUTH CHICAGO | Partially Verified | - | - |
| 26-06-223-012-0000 | 9031 S EXCHANGE AVE | Owned by City - | RT-4 | 10 SOUTH CHICAGO | Unverified | - | - |
| 26-06-412-029-0000 | 3132 E 93RD ST | Owned by City - | M1-2 | 10 SOUTH CHICAGO | Partially Verified | - | - |
| 21-32-205-009-0000 | 9516 S AVENUE N | Owned by City - | RT-4 PMD 6 | 10 SOUTH CHICAGO | Partially Verified Unverified | - | - |
| 26-05-306-009-0000 21-32-205-032-0000 | 8424 S BUFFALO AVE | Owned by City - Owned by City - | RT-4 | 10 EAST SIDE 10 SOUTH CHICAGO | Unverified | - | - |
| 26-05-102-007-0000 | 8817 S BURLEY AVE | Owned by City - | RT-4 | 10 SOUTH CHICAGO | Unverified | _ | - |
| 26-31-211-023-0000 | 13153 S BURLEY AVE | Owned by City - | RS-3 | 10 HEGEWISCH | Unverified | - | _ |
| 26-18-211-019-0000 | 10847 S BURLEY AVE | Owned by City - | M1-2 | 10 EAST SIDE | Unverified | - | _ |
| 26-06-411-017-0000 | 9218 S BALTIMORE AVE | Owned by City - | M1-2 | 10 SOUTH CHICAGO | Partially Verified | - | _ |
| 21-32-205-001-0000 | 8401 S BURLEY AVE | Owned by City - | RT-4 | 10 SOUTH CHICAGO | Unverified | - | _ |
| 21-31-427-026-0000 | 8624 S BALTIMORE AVE | Owned by City - | RS-3 | 10 SOUTH CHICAGO | Unverified | - | - |
| 26-06-411-033-0000 | 3056 E 93RD ST | Owned by City - | M1-2 | 10 SOUTH CHICAGO | Partially Verified | = | - |
| 26-06-210-012-0000 | 8833 S COMMERCIAL AVE | Owned by City - | B1-2 | 10 SOUTH CHICAGO | Unverified | - | - |
| 26-06-412-028-0000 | 3128 E 93RD ST | Owned by City - | M1-2 | 10 SOUTH CHICAGO | Partially Verified | - | - |
| 26-06-218-020-0000 | 8953 S HOUSTON AVE | Owned by City - | RT-4 | 10 SOUTH CHICAGO | Partially Verified | = | - |
| 26-06-210-027-0000 | 8812 S HOUSTON AVE | Owned by City - | RS-3 | 10 SOUTH CHICAGO | Unverified | - | - |
| 26-18-211-022-0000 | 10855 S BURLEY AVE | Owned by City - | M1-2 | 10 EAST SIDE | Unverified | - | - |
| 26-18-211-024-0000 | 10859 S BURLEY AVE | Owned by City - | M1-2 | 10 EAST SIDE | Unverified | - | - |
| 26-18-211-013-0000 | 10831 S BURLEY AVE | Owned by City - | M1-2 | 10 EAST SIDE | Unverified | - | - |
| 26-05-101-033-0000 26-06-412-027-0000 | 8740 S MACKINAW AVE 3126 E 93RD ST | Owned by City - | RS-2 M1-2 | 10 SOUTH CHICAGO 10 SOUTH CHICAGO | Partially Verified | - | - |
| 26-05-116-034-0000 | 9316 S HARBOR AVE | Owned by City - Owned by City - | RS-2 | 10 SOUTH CHICAGO | Partially Verified Partially Verified | | - |
| 26-30-305-039-0000 | 12602 S EXCHANGE AVE | Owned by City - | PMD 6 | 10 SOUTH DEERING | Unverified | _ | |
| 21-31-412-001-0000 | 8418 S BALTIMORE AVE | Owned by City - | RS-3 | 10 SOUTH CHICAGO | Unverified | = | _ |
| 26-31-410-023-0000 | 13542 S BRANDON AVE | Owned by City - | PMD 6 | 10 HEGEWISCH | Partially Verified | - | _ |
| 26-05-106-007-0000 | 8921 S MACKINAW AVE | Owned by City - | RS-2 | 10 SOUTH CHICAGO | Partially Verified | - | _ |
| 26-31-116-017-0000 | 13336 S COMMERCIAL AVE | Owned by City - | C1-1 | 10 HEGEWISCH | Unverified | - | - |
| 21-32-200-045-0000 | 8356 S BURLEY AVE | Owned by City - | RT-4 | 10 SOUTH CHICAGO | Unverified | - | - |
| 26-31-100-007-0000 | 13000 S TORRENCE AVE | Owned by City - | M2-2 | 10 HEGEWISCH | Unverified | - | - |
| 26-06-412-026-0000 | 3124 E 93RD ST | Owned by City - | M1-2 | 10 SOUTH CHICAGO | Partially Verified | = | - |
| 21-31-411-006-0000 | 8413 S ESCANABA AVE | | | | | | - |
| | | Owned by City - | RS-3 | 10 SOUTH CHICAGO | Unverified | - | |
| 26-05-105-034-0000 | 8926 S MACKINAW AVE | Owned by City - | RS-2 | 10 SOUTH CHICAGO | Unverified | - | - |
| 26-05-105-034-0000 26-06-422-002-0000 | 8926 S MACKINAW AVE 2917 E 94TH ST | Owned by City - Owned by City - | RS-2 M1-2 | 10 SOUTH CHICAGO 10 CALUMET HEIGHTS | Unverified Unverified | - | - |
| 26-05-105-034-0000 26-06-422-002-0000 26-18-205-032-0000 | 8926 S MACKINAW AVE 2917 E 94TH ST 10716 S BUFFALO AVE | Owned by City - Owned by City - Owned by City - | RS-2 M1-2 RS-2 | 10 SOUTH CHICAGO 10 CALUMET HEIGHTS 10 EAST SIDE | Unverified Unverified Partially Verified | - | - |
| 26-05-105-034-0000 26-06-422-002-0000 26-18-205-032-0000 26-05-106-010-0000 | 8926 S MACKINAW AVE 2917 E 94TH ST 10716 S BUFFALO AVE 8927 S MACKINAW AVE | Owned by City - Owned by City - Owned by City - Owned by City - | RS-2 M1-2 RS-2 RS-2 | 10 SOUTH CHICAGO 10 CALUMET HEIGHTS 10 EAST SIDE 10 SOUTH CHICAGO | Unverified Unverified Partially Verified Partially Verified | | |
| 26-05-105-034-0000 26-06-422-002-0000 26-18-205-032-0000 26-05-106-010-0000 26-30-306-021-0000 | 8926 S MACKINAW AVE 2917 E 94TH ST 10716 S BUFFALO AVE 8927 S MACKINAW AVE 2942 E 127TH ST | Owned by City - | RS-2 M1-2 RS-2 RS-2 RS-2 | 10 SOUTH CHICAGO 10 CALUMET HEIGHTS 10 EAST SIDE 10 SOUTH CHICAGO 10 SOUTH DEERING | Unverified Unverified Partially Verified Partially Verified Unverified | | |
| 26-05-105-034-0000 26-06-422-002-0000 26-18-205-032-0000 26-05-106-010-0000 26-30-306-021-0000 26-05-103-025-0000 | 8926 S MACKINAW AVE 2917 E 94TH ST 10716 S BUFFALO AVE 8927 S MACKINAW AVE 2942 E 127TH ST 8804 S MACKINAW AVE | Owned by City - | RS-2 M1-2 RS-2 RS-2 RS-2 RS-2 | 10 SOUTH CHICAGO 10 CALUMET HEIGHTS 10 EAST SIDE 10 SOUTH CHICAGO 10 SOUTH DEERING 10 SOUTH CHICAGO | Unverified Unverified Partially Verified Partially Verified Unverified Unverified | | |
| 26-05-105-034-0000 26-06-422-002-0000 26-18-205-032-0000 26-05-106-010-0000 26-30-306-021-0000 | 8926 S MACKINAW AVE 2917 E 94TH ST 10716 S BUFFALO AVE 8927 S MACKINAW AVE 2942 E 127TH ST | Owned by City - | RS-2 M1-2 RS-2 RS-2 RS-2 | 10 SOUTH CHICAGO 10 CALUMET HEIGHTS 10 EAST SIDE 10 SOUTH CHICAGO 10 SOUTH DEERING | Unverified Unverified Partially Verified Partially Verified Unverified | | |
| 26-05-105-034-0000 26-06-422-002-0000 26-18-205-032-0000 26-05-106-010-0000 26-30-306-021-0000 26-05-103-025-0000 25-13-205-025-0000 | 8926 S MACKINAW AVE 2917 E 947H ST 10716 S BUFFALO AVE 8927 S MACKINAW AVE 2942 E 1277H ST 8804 S MACKINAW AVE 10706 S TORRENCE AVE | Owned by City - | RS-2 M1-2 RS-2 RS-2 RS-2 RS-2 C1-1 | 10 SOUTH CHICAGO 10 CALUMET HEIGHTS 10 EAST SIDE 10 SOUTH CHICAGO 10 SOUTH DEERING 10 SOUTH CHICAGO 10 SOUTH DEERING | Unverified Unverified Partially Verified Partially Verified Unverified Unverified Unverified Unverified | | |
| 26-05-105-034-0000 26-06-422-002-0000 26-18-205-032-0000 26-05-106-010-0000 26-03-306-021-0000 26-05-103-025-0000 25-13-206-026-0000 26-06-413-033-0000 | 8926 S MACKINAW AVE 2917 E 94TH ST 10716 S BUFFALO AVE 8927 S MACKINAW AVE 2942 E 127TH ST 8804 S MACKINAW AVE 10706 S TORRENCE AVE 3214 E 93RD ST | Owned by City - | RS-2 M1-2 RS-2 RS-2 RS-2 RS-2 C1-1 B2-2 | 10 SOUTH CHICAGO 10 CALUMET HEIGHTS 10 EAST SIDE 10 SOUTH CHICAGO 10 SOUTH CHICAGO 10 SOUTH CHICAGO 10 SOUTH DEERING 10 SOUTH DEERING | Unverified Unverified Partially Verified Partially Verified Unverified Unverified Unverified Unverified Partially Verified | | |
| 26-05-105-034-0000 26-06-422-002-0000 26-18-205-032-0000 26-05-106-010-0000 26-03-306-021-0000 26-03-103-025-0000 25-13-206-026-0000 26-06-413-033-0000 26-05-103-032-0000 | 8926 S MACKINAW AVE 2917 E 94TH ST 10716 S BUFFALO AVE 8927 S MACKINAW AVE 2942 E 127TH ST 8804 S MACKINAW AVE 10706 S TORRENCE AVE 3214 E 93RD ST 8826 S MACKINAW AVE 8615 S BALTIMORE AVE 8458 S BUFFALO AVE | Owned by City | RS-2 M1-2 RS-2 RS-2 RS-2 C1-1 B2-2 RS-2 RS-3 RT-4 | 10 SOUTH CHICAGO 10 CALUMET HEIGHTS 10 EAST SIDE 10 SOUTH CHICAGO 10 SOUTH DEERING 10 SOUTH CHICAGO 10 SOUTH DEERING 10 SOUTH DEERING 10 SOUTH CHICAGO 10 SOUTH CHICAGO 10 SOUTH CHICAGO | Unverified Unverified Partially Verified Partially Verified Unverified | | |
| 26-05-105-034-0000 26-06-422-002-0000 26-08-205-032-0000 26-05-106-010-0000 26-30-306-021-0000 25-31-206-026-0000 25-31-206-026-0000 26-06-413-033-0000 26-05-103-032-0000 21-31-428-006-0000 21-32-05-05-0000 21-32-05-05-00000 21-32-05-05-00000 | 8926 S MACKINAW AVE 2917 E 94TH ST 10716 S BUFFALO AVE 8927 S MACKINAW AVE 2942 E 127TH ST 8804 S MACKINAW AVE 10706 S TORRENCE AVE 3214 E 93RD ST 8826 S MACKINAW AVE 8615 S BALTIMORE AVE 8458 S BUFFALO AVE 8817 S HOUSTON AVE | Owned by City | RS-2 M1-2 RS-2 RS-2 RS-2 C1-1 B2-2 RS-2 RS-2 RS-3 RT-4 | 10 SOUTH CHICAGO 10 CALUMET HEIGHTS 10 EAST SIDE 10 SOUTH CHICAGO 10 SOUTH DEERING 10 SOUTH DEERING 10 SOUTH DEERING 10 SOUTH CHICAGO | Unverified Unverified Partially Verified Partially Verified Unverified Unverified Unverified Partially Verified Unverified Unverified Unverified Unverified Unverified Unverified Unverified Unverified | | |
| 26-05-105-034-0000 26-06-422-002-0000 26-18-205-032-0000 26-05-106-010-0000 26-30-306-021-0000 25-13-206-026-0000 25-13-206-026-0000 25-05-103-032-0000 21-31-428-006-0000 21-31-428-006-0000 21-32-205-045-00000 26-06-211-007-00000 26-30-400-031-0000 | 8926 S MACKINAW AVE 2917 E 947H ST 10716 S BUFFALO AVE 8927 S MACKINAW AVE 2942 E 1277H ST 8804 S MACKINAW AVE 10706 S TORRENCE AVE 3214 E 93RD ST 8826 S MACKINAW AVE 8615 S BALTIMORE AVE 8458 S BUFFALO AVE 8458 S BUFFALO AVE 8417 S HOUSTON AVE 3028 E 1277H ST | Owned by City | RS-2 M1-2 RS-2 RS-2 RS-2 RS-2 C1-1 B2-2 RS-2 RS-3 RT-4 RS-3 RS-2 | 10 SOUTH CHICAGO 10 CALUMET HEIGHTS 10 EAST SIDE 10 SOUTH CHICAGO 10 SOUTH DEERING 10 SOUTH CHICAGO | Unverified Unverified Partially Verified Partially Verified Unverified Unverified Unverified Unverified Unverified Unverified Unverified Unverified Unverified Partially Verified Partially Verified | | |
| 26-05-105-034-0000 26-06-422-002-0000 26-18-205-932-0000 26-05-106-010-0000 26-30-306-021-0000 26-05-103-025-0000 25-06-413-033-0000 26-05-103-032-0000 21-31-248-006-0000 21-32-205-045-0000 26-06-211-007-00000 26-30-400-031-00000 26-06-216-038-00000 | 8926 S MACKINAW AVE 2917 E 94TH ST 10716 S BUFFALO AVE 8927 S MACKINAW AVE 2942 E 127TH ST 8804 S MACKINAW AVE 10706 S TORRENCE AVE 3214 E 93RD ST 8826 S MACKINAW AVE 8615 S BALTIMORE AVE 8458 S BUFFALO AVE 8817 S HOUSTON AVE 3028 E 127TH ST 8952 S COMMERCIAL AVE | Owned by City | RS-2 M1-2 RS-2 RS-2 RS-2 RS-2 C1-1 B2-2 RS-2 RS-3 RT-4 RS-3 RS-2 B1-2 | 10 SOUTH CHICAGO 10 CALUMET HEIGHTS 10 EAST SIDE 10 SOUTH CHICAGO 10 SOUTH DEERING 10 SOUTH CHICAGO | Unverified Unverified Partially Verified Partially Verified Unverified | | |
| 26-05-105-034-0000 26-06-422-002-0000 26-18-205-032-0000 26-05-106-010-0000 26-30-306-021-0000 25-31-206-025-0000 25-31-206-026-0000 26-06-413-033-0000 26-05-103-032-0000 21-31-428-006-0000 21-31-428-006-0000 26-30-400-031-0000 26-30-400-031-0000 26-06-211-007-0000 26-06-216-038-0000 26-05-103-029-0000 | 8926 S MACKINAW AVE 2917 E 94TH ST 10716 S BUFFALO AVE 8927 S MACKINAW AVE 2942 E 127TH ST 8804 S MACKINAW AVE 10706 S TORRENCE AVE 3214 E 93RD ST 8826 S MACKINAW AVE 8615 S BALTIMORE AVE 8458 S BUFFALO AVE 8817 S HOUSTON AVE 3028 E 127TH ST 9952 S COMMERCIAL AVE 8820 S MACKINAW AVE | Owned by City | RS-2 M1-2 RS-2 RS-2 RS-2 C1-1 B2-2 RS-2 RS-3 RT-4 RS-3 RS-2 B1-2 RS-2 | 10 SOUTH CHICAGO 10 CALUMET HEIGHTS 10 EAST SIDEE 10 SOUTH CHICAGO | Unverified Unverified Partially Verified Partially Verified Unverified | | |
| 26-05-105-034-0000 26-06-422-002-0000 26-18-205-032-0000 26-05-106-010-0000 26-30-306-021-0000 25-13-206-026-0000 25-13-206-026-0000 25-03-103-0000 25-03-103-0000 21-31-428-006-0000 21-31-428-006-0000 21-32-205-045-0000 26-06-211-007-0000 26-06-216-038-0000 26-06-216-038-00000 26-05-103-029-0000 26-18-211-011-0000 | 8926 S MACKINAW AVE 2917 E 947H ST 10716 S BUFFALO AVE 8927 S MACKINAW AVE 2942 E 1277H ST 8804 S MACKINAW AVE 10706 S TORRENCE AVE 3214 E 93RD ST 8826 S MACKINAW AVE 8615 S BALTIMORE AVE 8438 S BUFFALO AVE 8438 S BUFFALO AVE 8438 S EUFFALO AVE 8452 S COMMERCIAL AVE 8825 S MACKINAW AVE 10825 S BURLEY AVE | Owned by City | RS-2 M1-2 RS-2 RS-2 RS-2 RS-2 C1-1 B2-2 RS-3 RT-4 RS-3 RS-2 B1-2 RS-2 M1-2 | 10 SOUTH CHICAGO 10 CALUMET HEIGHTS 10 EAST SIDE 10 SOUTH CHICAGO 10 SOUTH DEERING 10 SOUTH CHICAGO | Unverified Unverified Partially Verified Partially Verified Unverified | | |
| 26-05-105-034-0000 26-06-422-002-0000 26-18-205-932-0000 26-05-106-010-0000 26-30-306-021-0000 25-13-206-026-0000 25-13-206-026-0000 25-05-103-032-0000 21-31-248-006-0000 21-32-205-045-0000 26-06-211-007-0000 26-06-216-038-0000 26-05-103-032-0000 21-35-205-045-0000 26-05-1101-0000 26-05-1101-0000 26-05-1101-0000 26-08-117-001-0000 | 8926 S MACKINAW AVE 2917 E 94TH ST 10716 S BUFFALO AVE 8927 S MACKINAW AVE 2942 E 127TH ST 8804 S MACKINAW AVE 10706 S TORRENCE AVE 3214 E 93RD ST 8826 S MACKINAW AVE 8615 S BALTIMORE AVE 8458 S BUFFALO AVE 8817 S HOUSTON AVE 3028 E 127TH ST 8952 S COMMERCIAL AVE 8820 S MACKINAW AVE 100325 S BURLEY AVE 10049 S EWING AVE | Owned by City | RS-2 M1-2 RS-2 RS-2 RS-2 RS-2 C1-1 B2-2 RS-2 RS-3 RT-4 RS-3 RS-2 B1-2 RS-2 M1-2 | 10 SOUTH CHICAGO 10 CALUMET HEIGHTS 10 EAST SIDE 10 SOUTH CHICAGO 10 SOUTH DEERING 10 SOUTH CHICAGO 10 EAST SIDE | Unverified Unverified Partially Verified Partially Verified Unverified | | |
| 26-05-105-034-0000 26-06-422-002-0000 26-18-205-032-0000 26-05-106-010-0000 26-30-306-021-0000 25-31-206-025-0000 25-31-206-026-0000 26-06-413-033-0000 26-06-103-032-0000 21-31-428-006-0000 21-31-428-006-0000 21-32-05-045-0000 26-06-211-007-0000 26-30-400-031-0000 26-06-210-3029-0000 26-18-211-011-0000 26-08-117-001-0000 26-08-117-001-0000 26-08-117-001-0000 26-08-117-001-0000 26-08-117-001-0000 26-08-117-001-0000 | 8926 S MACKINAW AVE 2917 E 94TH ST 10716 S BUFFALO AVE 8927 S MACKINAW AVE 2942 E 127TH ST 8804 S MACKINAW AVE 10706 S TORRENCE AVE 3214 E 93RD ST 8826 S MACKINAW AVE 8615 S BALTIMORE AVE 8815 S BALTIMORE AVE 8817 S HOUSTON AVE 3028 E 127TH ST 9952 S COMMERCIAL AVE 8820 S MACKINAW AVE 10825 S BUFFALO AVE 8820 S MACKINAW AVE 10825 S BURLEY AVE 10049 S EWING AVE | Owned by City | RS-2 M1-2 RS-2 RS-2 RS-2 RS-2 RS-2 RS-3 RT-4 RS-3 RS-3 RS-2 RS-2 RS-2 RS-2 RS-2 RS-2 RS-2 RS-2 | 10 SOUTH CHICAGO 10 CALUMET HEIGHTS 10 EAST SIDE 10 SOUTH CHICAGO 10 EAST SIDE 10 EAST SIDE 10 SOUTH CHICAGO | Unverified Unverified Partially Verified Partially Verified Unverified | | |
| 26-05-105-034-0000 26-06-422-002-0000 26-18-205-932-0000 26-05-106-010-0000 26-30-306-021-0000 25-13-206-026-0000 25-13-206-026-0000 25-05-103-032-0000 21-31-248-006-0000 21-32-205-045-0000 26-06-211-007-0000 26-06-216-038-0000 26-05-103-032-0000 21-35-205-045-0000 26-05-1101-0000 26-05-1101-0000 26-05-1101-0000 26-08-117-001-0000 | 8926 S MACKINAW AVE 2917 E 94TH ST 10716 S BUFFALO AVE 8927 S MACKINAW AVE 2942 E 127TH ST 8804 S MACKINAW AVE 10706 S TORRENCE AVE 3214 E 93RD ST 8826 S MACKINAW AVE 8615 S BALTIMORE AVE 8458 S BUFFALO AVE 8817 S HOUSTON AVE 3028 E 127TH ST 8952 S COMMERCIAL AVE 8820 S MACKINAW AVE 100325 S BURLEY AVE 10049 S EWING AVE | Owned by City | RS-2 M1-2 RS-2 RS-2 RS-2 RS-2 C1-1 B2-2 RS-2 RS-3 RT-4 RS-3 RS-2 B1-2 RS-2 M1-2 | 10 SOUTH CHICAGO 10 CALUMET HEIGHTS 10 EAST SIDE 10 SOUTH CHICAGO 10 SOUTH DEERING 10 SOUTH CHICAGO 10 EAST SIDE | Unverified Unverified Partially Verified Partially Verified Unverified | | |
| 26-05-105-034-0000 26-06-422-002-0000 26-18-205-032-0000 26-05-106-010-0000 26-30-306-021-0000 25-13-206-026-0000 25-13-206-026-0000 25-13-206-026-0000 21-31-428-006-0000 21-31-428-006-0000 21-31-205-045-0000 26-05-110-107-00000 26-05-110-1010-0000 26-05-110-30-029-0000 26-18-211-011-0000 26-08-117-001-0000 26-05-1105-035-00000 26-05-1105-035-00000 26-05-1105-035-00000 | 8926 S MACKINAW AVE 2917 E 947H ST 10716 S BUFFALO AVE 8927 S MACKINAW AVE 2942 E 1277H ST 8804 S MACKINAW AVE 10706 S TORRENCE AVE 3214 E 93RD ST 8826 S MACKINAW AVE 8615 S BALTIMORE AVE 8438 S BUFFALO AVE 8438 S BUFFALO AVE 8438 S EUFFALO AVE 8438 S EUFFALO AVE 8425 S MACKINAW AVE 1028 E 127TH ST 8952 S COMMERCIAL AVE 8820 S MACKINAW AVE 10825 S BURLEY AVE 10049 S EWING AVE 10412 S COMMERCIAL AVE | Owned by City | RS-2 M1-2 RS-2 RS-2 RS-2 RS-2 C1-1 B2-2 RS-3 RS-3 RS-3 RS-3 RS-2 B1-2 M1-2 M1-1 RS-2 | 10 SOUTH CHICAGO 10 CALUMET HEIGHTS 10 EAST SIDE 10 SOUTH CHICAGO 10 SOUTH DEERING 10 SOUTH CHICAGO 10 EAST SIDE 10 SOUTH CHICAGO 10 SOUTH CHICAGO | Unverified Unverified Partially Verified Partially Verified Unverified | | |
| 26-05-105-034-0000 26-06-422-002-0000 26-18-205-032-0000 26-05-106-010-0000 26-30-306-021-0000 25-03-306-021-0000 25-13-206-026-0000 25-06-413-033-0000 25-05-103-032-0000 21-31-428-006-0000 21-31-2205-045-0000 26-06-211-007-0000 26-06-216-038-0000 26-06-216-038-0000 26-08-117-001-0000 26-08-117-001-0000 26-08-117-001-0000 26-08-117-001-0000 26-07-164-005-0000 21-31-412-004-0000 26-06-210-026-0000 26-05-100-020-0000 | 8926 S MACKINAW AVE 2917 E 947H ST 10716 S BUFFALO AVE 8927 S MACKINAW AVE 2942 E 1277H ST 8804 S MACKINAW AVE 10706 S TORRENCE AVE 3214 E 93RD ST 8826 S MACKINAW AVE 8615 S BALTIMORE AVE 8438 S BUFFALO AVE 8438 S BUFFALO AVE 8438 S BUFFALO AVE 8438 S EUFFALO AVE 8427 S HOUSTON AVE 10825 S COMMERCIAL AVE 8820 S MACKINAW AVE 10825 S BURLEY AVE 10049 S EWING AVE 10112 S COMMERCIAL AVE 8426 S BALTIMORE AVE 8426 S BALTIMORE AVE 8426 S BALTIMORE AVE 8426 S BALTIMORE AVE 84310 S HOUSTON AVE 8755 S BURLEY AVE | Owned by City | RS-2 M1-2 RS-2 RS-2 RS-2 RS-2 C1-1 B2-2 RS-3 RS-3 RS-3 RS-2 B1-2 M1-2 M1-1 RS-2 RS-2 RS-2 RS-2 RS-2 RS-2 RS-2 RS-2 | 10 SOUTH CHICAGO 10 CALUMET HEIGHTS 10 EAST SIDE 10 SOUTH CHICAGO 10 SOUTH DEERING 10 SOUTH CHICAGO | Unverified Unverified Partially Verified Partially Verified Unverified | | |
| 26-05-105-034-0000 26-06-422-002-0000 26-05-106-010-0000 26-05-106-010-0000 26-30-306-021-0000 25-13-206-026-0000 25-13-206-026-0000 25-13-206-026-0000 26-06-413-033-0000 26-05-103-032-0000 21-31-428-006-0000 21-31-428-006-0000 26-06-211-007-0000 26-06-216-038-0000 26-05-103-029-0000 26-103-029-0000 26-05-105-035-00000 26-05-105-035-00000 26-05-105-035-00000 26-05-105-035-00000 26-05-105-035-00000 26-05-100-020-00000 26-05-100-020-00000 21-31-412-004-00000 26-05-100-020-0000000000000000000000000000 | 8926 S MACKINAW AVE 2917 E 94TH ST 10716 S BUFFALO AVE 8927 S MACKINAW AVE 2942 E 127TH ST 8804 S MACKINAW AVE 10706 S TORRENCE AVE 3214 E 93RD ST 8826 S MACKINAW AVE 8615 S BALTIMORE AVE 8458 S BUFFALO AVE 8817 S HOUSTON AVE 3028 E 127TH ST 8925 S COMMERCIAL AVE 8820 S MACKINAW AVE 10825 S BURLEY AVE 10049 S EWING AVE 8928 S MACKINAW AVE 10112 S COMMERCIAL AVE 8810 S HOUSTON AVE 8928 S MACKINAW AVE 10112 S COMMERCIAL AVE 8810 S HOUSTON AVE 8855 S BURLEY AVE | Owned by City | RS-2 M1-2 RS-2 RS-2 RS-2 RS-2 C1-1 RS-2 RS-2 RS-3 RS-2 RS-3 RS-2 RS-2 RS-2 RS-2 RS-2 RS-2 RS-2 RS-2 | 10 SOUTH CHICAGO 10 CALUMET HEIGHTS 10 EAST SIDE 10 SOUTH CHICAGO 10 EAST SIDE 10 EAST SIDE 10 SOUTH CHICAGO | Unverified Unverified Partially Verified Partially Verified Unverified | | |
| 26-05-105-034-0000 26-06-422-002-0000 26-18-205-032-0000 26-05-106-010-0000 26-30-306-021-0000 25-31-3206-025-0000 25-13-206-025-0000 25-13-206-026-0000 21-31-428-006-0000 21-31-428-006-0000 26-31-007-0000 26-30-400-031-0000 26-06-211-007-0000 26-08-110-0000 26-08-110-0000 26-08-110-0000 26-08-110-0000 26-08-110-0000 26-08-110-0000 26-08-110-0000 26-08-110-0000 26-08-110-0000 26-08-100-0000 21-31-412-004-0000 26-08-100-020-0000 26-08-100-020-0000 26-08-100-020-0000 26-08-100-020-0000 | 8926 S MACKINAW AVE 2917 E 94TH ST 10716 S BUFFALO AVE 8927 S MACKINAW AVE 2942 E 127TH ST 8804 S MACKINAW AVE 10706 S TORRENCE AVE 3214 E 93RD ST 8226 S MACKINAW AVE 8615 S BALTIMORE AVE 8458 S BUFFALO AVE 8925 S COMMERCIAL AVE 8926 S MACKINAW AVE 10325 S BURLEY AVE 10049 S EWING AVE 8928 S MACKINAW AVE 10112 S COMMERCIAL AVE 8426 S BALTIMORE AVE 8426 S BALTIMORE AVE 84310 S HOUSTON AVE 8755 S BURLEY AVE 8630 S BALTIMORE AVE 8630 S BALTIMORE AVE 8630 S BALTIMORE AVE | Owned by City | RS-2 M1-2 RS-2 RS-2 RS-2 RS-2 RS-2 C1-1 B2-2 RS-3 RT-4 RS-3 RS-2 M1-2 M1-2 M1-2 RS-3 RS-2 RS-2 RS-2 RS-2 RS-2 RS-2 RS-2 RS-2 | 10 SOUTH CHICAGO 10 CALUMET HEIGHTS 10 EAST SIDE 10 SOUTH CHICAGO 10 SOUTH DEERING 10 SOUTH CHICAGO | Unverified Unverified Partially Verified Partially Verified Unverified Dartially Verified | | |
| 26-05-105-034-0000 26-06-422-002-0000 26-18-205-032-0000 26-05-106-010-0000 26-30-306-021-0000 25-13-206-026-0000 25-13-206-026-0000 25-13-206-026-0000 25-06-213-032-0000 21-31-428-006-0000 21-31-228-045-0000 26-06-211-007-0000 26-06-216-038-0000 26-06-216-038-0000 26-08-117-001-0000 26-08-117-001-0000 26-08-117-001-0000 26-08-117-001-0000 26-08-117-001-0000 21-31-412-004-0000 21-31-412-004-0000 21-31-412-004-0000 21-31-412-004-0000 21-31-412-004-0000 21-31-412-004-0000 21-31-412-004-0000 21-31-412-004-0000 21-31-412-004-0000 21-31-412-004-0000 21-31-412-004-0000 21-31-412-004-0000 21-31-412-103-030-0000 21-31-412-103-030-0000 | 8926 S MACKINAW AVE 2917 E 94TH ST 10716 S BUFFALO AVE 8927 S MACKINAW AVE 2942 E 127TH ST 8804 S MACKINAW AVE 10706 S TORRENCE AVE 3214 E 93RD ST 8826 S MACKINAW AVE 8615 S BALTIMORE AVE 8438 S BUFFALO AVE 8438 S BUFFALO AVE 8438 S BUFFALO AVE 8438 S BUFFALO AVE 8427 S HOUSTON AVE 10825 S COMMERCIAL AVE 8820 S MACKINAW AVE 10825 S BURLEY AVE 10049 S EWING AVE 10112 S COMMERCIAL AVE 8426 S BALTIMORE AVE 8426 S BALTIMORE AVE 8426 S BALTIMORE AVE 8430 S HOUSTON AVE 8530 S BULLEY AVE 8630 S BALTIMORE AVE 8630 S BALTIMORE AVE 8630 S BALTIMORE AVE 8630 S BALTIMORE AVE 8632 S BACKINAW AVE | Owned by City | RS-2 M1-2 RS-2 RS-2 RS-2 RS-2 C1-1 B2-2 RS-3 RS-3 RS-3 RS-2 B1-2 M1-2 M1-1 RS-2 RS-2 RS-3 RS-2 RS-3 RS-2 RS-3 RS-2 RS-2 RS-3 RS-2 RS-2 RS-2 RS-2 RS-2 RS-2 RS-2 RS-2 | 10 SOUTH CHICAGO 10 CALUMET HEIGHTS 10 EAST SIDE 10 SOUTH CHICAGO 10 SOUTH DEERING 10 SOUTH CHICAGO | Unverified Unverified Partially Verified Partially Verified Unverified Partially Verified Unverified Partially Verified Unverified | | |
| 26-05-105-034-0000 26-06-422-002-0000 26-05-106-010-0000 26-05-106-010-0000 26-05-106-010-0000 25-103-025-0000 25-103-025-0000 25-13-206-026-0000 26-06-13-033-0000 26-05-103-032-0000 21-31-428-006-0000 21-31-428-006-0000 26-06-211-007-0000 26-06-211-007-0000 26-05-103-029-0000 26-105-103-029-0000 26-105-105-035-0000 26-05-105-035-0000 26-05-105-035-0000 26-05-100-020-0000 26-05-100-020-0000 26-05-100-020-0000 26-05-106-009-00000 26-05-106-009-00000 26-05-106-009-00000 26-05-106-009-00000 26-05-108-00000000000000000000000000000000 | 8926 S MACKINAW AVE 2917 E 94TH ST 10716 S BUFFALO AVE 8927 S MACKINAW AVE 2942 E 127TH ST 8804 S MACKINAW AVE 10706 S TORRENCE AVE 3214 E 93RD ST 8826 S MACKINAW AVE 8615 S BALTIMORE AVE 8458 S BUFFALO AVE 8817 S HOUSTON AVE 3028 E 127TH ST 8925 S COMMERCIAL AVE 8820 S MACKINAW AVE 10825 S BURLEY AVE 10049 S EWING AVE 8928 S MACKINAW AVE 8103 S HOUSTON AVE 8928 S MACKINAW AVE 8910 S HOUSTON AVE 8928 S MACKINAW AVE 8928 S MACKINAW AVE 8928 S MACKINAW AVE 8930 S BALTIMORE AVE 8930 S BALTIMORE AVE 8930 S BALTIMORE AVE 8932 S MACKINAW AVE 8925 S MACKINAW AVE | Owned by City | RS-2 M1-2 RS-2 RS-2 RS-2 RS-2 C1-1 B2-2 RS-3 RS-2 RS-3 RS-2 RS-2 RS-2 RS-2 RS-2 RS-2 RS-3 RS-2 RS-3 RS-2 RS-3 RS-2 RS-3 RS-2 RS-3 RS-2 RS-3 RS-2 RS-3 RS-2 RS-3 RS-2 RS-3 RS-2 RS-3 RS-2 RS-3 RS-2 RS-3 RS-2 RS-3 RS-2 RS-3 RS-2 RS-3 RS-2 RS-3 RS-2 RS-3 RS-2 RS-3 RS-3 RS-2 RS-3 RS-3 RS-2 RS-3 RS-3 RS-2 RS-3 RS-3 RS-2 RS-3 RS-3 RS-2 RS-3 RS-3 RS-3 RS-3 RS-3 RS-3 RS-3 RS-3 | 10 SOUTH CHICAGO 10 CALUMET HEIGHTS 10 EAST SIDE 10 SOUTH CHICAGO 10 SOUTH CHICAGO 10 SOUTH DEERING 10 SOUTH CHICAGO 10 EAST SIDE 10 EAST SIDE 10 SOUTH CHICAGO | Unverified Unverified Partially Verified Partially Verified Unverified | | |
| 26-05-105-034-0000 26-06-422-002-0000 26-18-205-032-0000 26-05-106-010-0000 26-30-306-021-0000 25-31-3206-025-0000 25-13-206-025-0000 25-13-206-026-0000 21-31-428-006-0000 21-31-428-006-0000 21-31-428-006-0000 26-05-101-007-0000 26-06-211-007-0000 26-06-211-007-0000 26-08-110-007-0000 26-08-110-007-0000 26-08-117-001-0000 26-08-117-001-0000 26-05-105-035-0000 26-05-100-0000 21-31-412-004-0000 26-05-100-020-0000 26-05-100-020-0000 26-05-100-020-0000 26-05-103-030-00000 26-05-103-030-00000 26-05-103-030-00000 26-05-103-030-00000 26-05-103-030-00000 26-05-103-030-00000 26-05-103-030-00000 26-05-103-030-00000 26-05-103-030-00000 26-05-103-030-00000 26-05-103-030-00000 26-05-103-030-00000 26-05-103-030-00000 26-05-103-030-00000 26-05-103-030-00000 26-05-103-030-00000 26-05-103-030-00000 26-05-103-030-00000 26-05-103-030-00000 | 8926 S MACKINAW AVE 2917 E 94TH ST 10716 S BUFFALO AVE 8927 S MACKINAW AVE 2942 E 127TH ST 8804 S MACKINAW AVE 10706 S TORRENCE AVE 3214 E 93RD ST 8226 S MACKINAW AVE 8615 S BALTIMORE AVE 8458 S BUFFALO AVE 84515 S BALTIMORE AVE 8458 S BUFFALO AVE 8458 S BUFFALO AVE 8458 S BUFFALO AVE 8450 S MACKINAW AVE 10328 S LIZTTH ST 10049 S EWING AVE 8928 S MACKINAW AVE 10112 S COMMERCIAL AVE 8426 S BALTIMORE AVE 8426 S BALTIMORE AVE 84310 S HOUSTON AVE 85310 S BURLEY AVE 85310 S BURLEY AVE 85310 S BURLEY AVE 8532 S MACKINAW AVE 85310 S BURLEY AVE 85310 S BALTIMORE AVE 8532 S MACKINAW AVE | Owned by City | RS-2 M1-2 RS-2 RS-2 RS-2 RS-2 RS-2 RS-3 RT-4 RS-3 RS-2 B1-2 M1-2 M1-2 M1-2 RS-3 RS-2 RS-2 RS-2 RS-2 RS-2 RS-2 RS-2 RS-2 | 10 SOUTH CHICAGO 10 CALUMET HEIGHTS 10 EAST SIDE 10 SOUTH CHICAGO 10 SOUTH DEERING 10 SOUTH CHICAGO 10 SOUTH DEERING 10 EAST SIDE | Unverified Unverified Partially Verified Partially Verified Unverified | | |
| 26-05-105-034-0000 26-06-422-002-0000 26-18-205-032-0000 26-05-106-010-0000 26-30-306-021-0000 25-05-103-025-0000 25-13-206-026-0000 25-13-206-026-0000 25-06-413-033-0000 21-31-428-006-0000 21-31-2295-045-0000 26-06-211-007-0000 26-06-216-038-0000 26-06-216-038-0000 26-08-117-001-0000 26-08-117-001-0000 26-08-117-001-0000 26-08-117-001-0000 21-31-412-004-0000 21-31-412-004-0000 21-31-412-004-0000 21-31-412-004-0000 21-31-412-009-0000 21-31-412-009-0000 21-31-412-009-0000 21-31-412-009-0000 21-31-412-009-0000 21-31-412-009-0000 21-31-412-009-0000 21-31-412-009-0000 21-31-412-009-0000 21-31-412-009-0000 21-31-412-009-0000 21-31-412-009-0000 21-31-412-009-0000 21-31-412-009-0000 21-31-412-009-0000 21-31-412-009-0000 21-31-412-009-0000 21-31-412-009-0000 21-31-412-009-0000 21-31-412-009-0000 | 8926 S MACKINAW AVE 2917 E 94TH ST 10716 S BUFFALO AVE 8927 S MACKINAW AVE 2942 E 127TH ST 8804 S MACKINAW AVE 10706 S TORRENCE AVE 3214 E 93RD ST 8826 S MACKINAW AVE 8615 S BALTIMORE AVE 8438 S BUFFALO AVE 8438 S BUFFALO AVE 8438 S BUFFALO AVE 8438 S BUFFALO AVE 8427 S BULTY AVE 10825 S COMMERCIAL AVE 8820 S MACKINAW AVE 10825 S BURLEY AVE 10049 S EWING AVE 10112 S COMMERCIAL AVE 8426 S BALTIMORE AVE 8426 S BALTIMORE AVE 8426 S BALTIMORE AVE 8426 S BALTIMORE AVE 8430 S HOUSTON AVE 8530 S BALTIMORE AVE 8530 S BALTIMORE AVE 8530 S BALTIMORE AVE 8522 S MACKINAW AVE 8622 S MACKINAW AVE 8623 S BURLEY AVE 8623 S BURLEY AVE | Owned by City | RS-2 M1-2 RS-2 RS-2 RS-2 RS-2 RS-2 C1-1 B2-2 RS-3 RS-3 RS-3 RS-2 B1-2 M1-2 M1-1 RS-2 RS-3 RS-2 RS-3 RS-2 RS-3 RS-2 RS-3 RS-2 RS-2 RS-3 RS-2 RS-2 RS-2 RS-2 RS-2 RS-2 RS-2 RS-2 | 10 SOUTH CHICAGO 10 CALUMET HEIGHTS 10 EAST SIDE 10 SOUTH CHICAGO 10 SOUTH DEERING 10 SOUTH CHICAGO | Unverified Unverified Partially Verified Partially Verified Unverified | | |
| 26-05-105-034-0000 26-06-422-002-0000 26-08-205-032-0000 26-05-106-010-0000 26-30-306-021-0000 25-30-306-021-0000 25-31-206-026-0000 26-06-413-033-0000 26-06-413-033-0000 21-31-428-006-0000 21-31-428-006-0000 21-31-428-006-0000 26-06-211-007-0000 26-06-211-007-0000 26-06-210-0000 26-05-103-029-0000 26-18-211-011-0000 26-05-105-035-0000 26-05-100-0000 21-31-412-004-0000 26-05-100-0000 26-05-106-009-0000 26-05-106-009-0000 26-05-106-009-0000 26-05-103-030-0000 26-05-103-030-0000 26-05-103-030-0000 26-05-103-030-0000 26-05-103-030-0000 26-05-103-030-0000 26-05-103-030-0000 26-05-103-030-0000 26-05-103-030-0000 26-05-103-030-0000 26-05-103-030-0000 26-05-100-00000 26-05-100-00000 26-05-100-00000000 26-05-100-0000000000000000000000000000000 | 8926 S MACKINAW AVE 2917 E 94TH ST 10716 S BUFFALO AVE 8927 S MACKINAW AVE 2942 E 127TH ST 8804 S MACKINAW AVE 10706 S TORRENCE AVE 3214 E 93RD ST 8826 S MACKINAW AVE 8615 S BALTIMORE AVE 8458 S BUFFALO AVE 8817 S HOUSTON AVE 8028 E 127TH ST 8925 S COMMERCIAL AVE 8820 S MACKINAW AVE 10825 S BURLEY AVE 10049 S EWING AVE 8928 S MACKINAW AVE 8928 S MACKINAW AVE 10112 S COMMERCIAL AVE 8810 S HOUSTON AVE 8975 S BURLEY AVE 8030 S BALTIMORE AVE 8810 S HOUSTON AVE 8925 S MACKINAW AVE 8925 S BURLEY AVE 8032 S BURLEY AVE | Owned by City | RS-2 M1-2 RS-2 RS-2 RS-2 RS-2 C1-1 B2-2 RS-3 RS-2 RS-3 RS-2 RS-2 M1-1 RS-2 RS-3 RS-2 RS-3 RS-3 RS-3 RS-3 RS-3 RS-3 RS-3 RS-3 | 10 SOUTH CHICAGO 10 CALUMET HEIGHTS 10 EAST SIDE 10 SOUTH CHICAGO | Unverified Unverified Partially Verified Partially Verified Unverified | | |
| 26-05-105-034-0000 26-06-422-002-0000 26-18-205-032-0000 26-05-106-010-0000 26-30-306-021-0000 25-05-103-025-0000 25-13-206-026-0000 25-13-206-026-0000 25-13-206-026-0000 21-31-428-006-0000 21-31-205-045-0000 26-06-211-007-0000 26-06-211-007-0000 26-06-211-007-0000 26-08-117-001-0000 26-08-117-001-0000 26-05-105-035-0000 26-05-105-035-0000 26-05-100-0000 21-31-412-004-0000 26-05-100-00000 26-05-100-00000 26-05-100-000000 26-05-100-0000000 26-05-100-0000000000000000000000000000000 | 8926 S MACKINAW AVE 2917 E 94TH ST 10716 S BUFFALO AVE 8927 S MACKINAW AVE 2942 E 127TH ST 8804 S MACKINAW AVE 10706 S TORRENCE AVE 3214 E 93RD ST 8826 S MACKINAW AVE 8615 S BALTIMORE AVE 8815 S HOLDSTON AVE 8815 S BUFFALO AVE 8817 S HOUSTON AVE 10825 S DURLEY AVE 10049 S EWING AVE 8928 S MACKINAW AVE 10112 S COMMERCIAL AVE 8828 S BALTIMORE AVE 8928 S MACKINAW AVE 10112 S COMMERCIAL AVE 8821 S HOUSTON AVE 8928 S MACKINAW AVE 10112 S COMMERCIAL AVE 8822 S MACKINAW AVE 10112 S COMMERCIAL AVE 8822 S MACKINAW AVE 10112 S COMMERCIAL AVE 8822 S MACKINAW AVE 8010 S BUSTEY AVE 8030 S BALTIMORE AVE 8822 S MACKINAW AVE 8012 S MACKINAW AVE 8022 S BURLEY AVE 8023 S BURLEY AVE 8023 S BURLEY AVE 8023 S BURLEY AVE | Owned by City | RS-2 M1-2 RS-2 RS-2 RS-2 RS-2 RS-2 C1-1 B2-2 RS-3 RS-3 RS-3 RS-2 B1-2 M1-2 M1-1 RS-2 RS-3 RS-2 RS-3 RS-2 RS-3 RS-2 RS-3 RS-2 RS-2 RS-3 RS-2 RS-2 RS-2 RS-2 RS-2 RS-2 RS-2 RS-2 | 10 SOUTH CHICAGO 10 CALUMET HEIGHTS 10 EAST SIDE 10 SOUTH CHICAGO 10 SOUTH DEERING 10 SOUTH CHICAGO 10 SOUTH | Unverified Unverified Partially Verified Partially Verified Unverified | | |
| 26-05-105-034-0000 26-06-422-002-0000 26-08-205-032-0000 26-05-106-010-0000 26-30-306-021-0000 25-30-306-021-0000 25-31-206-026-0000 26-06-413-033-0000 26-06-413-033-0000 21-31-428-006-0000 21-31-428-006-0000 21-31-428-006-0000 26-06-211-007-0000 26-06-211-007-0000 26-06-210-0000 26-05-103-029-0000 26-18-211-011-0000 26-05-105-035-0000 26-05-100-0000 21-31-412-004-0000 26-05-100-0000 26-05-106-009-0000 26-05-106-009-0000 26-05-106-009-0000 26-05-103-030-0000 26-05-103-030-0000 26-05-103-030-0000 26-05-103-030-0000 26-05-103-030-0000 26-05-103-030-0000 26-05-103-030-0000 26-05-103-030-0000 26-05-103-030-0000 26-05-103-030-0000 26-05-103-030-0000 26-05-100-00000 26-05-100-00000 26-05-100-00000000 26-05-100-0000000000000000000000000000000 | 8926 S MACKINAW AVE 2917 E 94TH ST 10716 S BUFFALO AVE 8927 S MACKINAW AVE 2942 E 127TH ST 8804 S MACKINAW AVE 10706 S TORRENCE AVE 3214 E 93RD ST 8826 S MACKINAW AVE 8615 S BALTIMORE AVE 8458 S BUFFALO AVE 8817 S HOUSTON AVE 8028 E 127TH ST 8925 S COMMERCIAL AVE 8820 S MACKINAW AVE 10825 S BURLEY AVE 10049 S EWING AVE 8928 S MACKINAW AVE 8928 S MACKINAW AVE 10112 S COMMERCIAL AVE 8810 S HOUSTON AVE 8975 S BURLEY AVE 8030 S BALTIMORE AVE 8810 S HOUSTON AVE 8925 S MACKINAW AVE 8925 S BURLEY AVE 8032 S BURLEY AVE | Owned by City | RS-2 M1-2 RS-2 RS-2 RS-2 RS-2 RS-2 RS-3 RT-4 RS-3 RS-2 B1-2 M1-2 M1-1 RS-2 RS-2 RS-3 RS-2 RS-2 RS-2 RS-2 RS-2 RS-2 RS-2 RS-2 | 10 SOUTH CHICAGO 10 CALUMET HEIGHTS 10 EAST SIDE 10 SOUTH CHICAGO | Unverified Unverified Partially Verified Partially Verified Unverified | | |
| 26-05-105-034-0000 26-06-422-002-0000 26-18-205-032-0000 26-30-106-010-0000 26-30-306-021-0000 25-30-306-021-0000 25-13-206-026-0000 25-13-206-026-0000 25-13-206-026-0000 21-31-228-006-0000 21-31-228-045-0000 26-30-400-031-0000 26-06-211-007-0000 26-08-117-001-0000 26-08-117-001-0000 26-08-117-001-0000 26-08-117-001-0000 26-08-117-001-0000 26-08-117-001-0000 21-31-412-004-0000 21-31-412-004-0000 21-31-412-004-0000 21-31-412-1011-0000 26-05-100-300-0000 26-05-100-300-0000 26-05-101-101-00000 26-05-101-101-00000 26-05-101-101-00000 26-05-101-101-00000 26-05-101-0000000000 26-101-101-00000000000000000000000000000 | 8926 S MACKINAW AVE 2917 E 94TH ST 10716 S BUFFALO AVE 8927 S MACKINAW AVE 2942 E 127TH ST 8804 S MACKINAW AVE 10706 S TORRENCE AVE 3214 E 93RD ST 8826 S MACKINAW AVE 8615 S BALTIMORE AVE 8415 S BUFFALO AVE 8415 S BUFFALO AVE 8417 S HOUSTON AVE 10825 S COMMERCIAL AVE 8820 S MACKINAW AVE 10825 S BURLEY AVE 10049 S EWING AVE 10112 S COMMERCIAL AVE 8426 S BALTIMORE AVE 8430 S HOUSTON AVE 8530 S BALTIMORE AVE 8530 S BALTIMORE AVE 8630 S BALTIMORE AVE 8630 S BALTIMORE AVE 8630 S BALTIMORE AVE 8632 S BALEY AVE 8632 S BALEY AVE 8632 S BALEY AVE 8632 S BALEY AVE 8632 S BURLEY AVE 8723 S BURLEY AVE 8723 S BURLEY AVE 8723 S BURLEY AVE | Owned by City | RS-2 M1-2 RS-2 RS-2 RS-2 RS-2 C1-1 B2-2 RS-3 RS-3 RS-3 RS-2 B1-2 M1-2 M1-1 RS-2 RS-3 RS-2 RS-3 RS-2 RS-2 RS-3 RS-2 RS-2 RS-3 RS-2 RS-3 RS-2 RS-2 RS-2 RS-3 RS-2 RS-2 RS-2 RS-2 RS-2 RS-2 RS-2 RS-2 | 10 SOUTH CHICAGO 10 CALUMET HEIGHTS 10 EAST SIDE 10 SOUTH CHICAGO 10 SOUTH DEERING 10 SOUTH CHICAGO | Unverified Partially Verified Partially Verified Unverified | | |
| 26-05-105-034-0000 26-06-422-002-0000 26-08-205-032-0000 26-05-106-010-0000 26-03-306-021-0000 25-03-306-021-0000 25-03-306-021-0000 25-13-206-026-0000 21-31-248-006-0000 21-31-428-006-0000 21-31-428-006-0000 21-31-428-006-0000 26-05-103-032-0000 26-06-211-007-0000 26-06-211-007-0000 26-05-103-029-0000 26-108-211-011-0000 26-05-105-035-0000 26-05-100-0000 21-31-412-004-0000 26-05-100-020-0000 26-05-100-020-0000 26-05-100-0000 26-05-100-00000 26-05-100-00000 26-05-100-00000 26-05-100-000000 26-05-100-0000000000000000000000000000000 | 8926 S MACKINAW AVE 2917 E 94TH ST 10716 S BUFFALO AVE 8927 S MACKINAW AVE 2942 E 127TH ST 8804 S MACKINAW AVE 10706 S TORRENCE AVE 3214 E 93RD ST 8826 S MACKINAW AVE 8615 S BALTIMORE AVE 8458 S BUFFALO AVE 8817 S HOUSTON AVE 3028 E 127TH ST 8952 S COMMERCIAL AVE 8820 S MACKINAW AVE 10825 S BURLEY AVE 10049 S EWING AVE 8928 S MACKINAW AVE 81013 S COMMERCIAL AVE 8820 S MACKINAW AVE 10112 S COMMERCIAL AVE 8820 S MACKINAW AVE 10112 S COMMERCIAL AVE 8820 S MACKINAW AVE 10112 S COMMERCIAL AVE 8826 S BALTIMORE AVE 8810 S HOUSTON AVE 8755 S BURLEY AVE 8030 S BALTIMORE AVE 8925 S MACKINAW AVE 8021 S MACKINAW AVE 8022 S MACKINAW AVE 8022 S MACKINAW AVE 8023 S BURLEY AVE 8030 S BURLEY AVE 8030 S BALTIMORE AVE 8031 S BURLEY AVE 8032 S BURLEY AVE 8032 S BURLEY AVE 8032 S BURLEY AVE 8028 S BURLEY AVE 8028 S BURLEY AVE | Owned by City | RS-2 M1-2 RS-2 RS-2 RS-2 RS-2 C1-1 B2-2 RS-3 RS-2 RS-3 RS-2 M1-2 RS-2 RS-2 RS-3 RS-3 RS-3 RS-3 RS-3 RS-2 RS-3 RS-3 RS-2 RS-3 RS-2 RS-3 RS-2 RS-3 RS-2 RS-3 RS-2 RS-3 RS-2 RS-3 RS-2 RS-3 RS-2 RS-3 RS-2 RS-3 RS-2 RS-3 RS-2 RS-3 RS-2 RS-3 RS-2 RS-3 RS-2 RS-3 RS-2 RS-3 RS-2 RS-3 RS-2 RS-3 RS-2 RS-3 RS-2 RS-3 RS-2 RS-3 RS-2 RS-3 RS-2 RS-3 RS-2 RS-3 RS-2 RS-3 RS-2 RS-3 RS-3 RS-2 RS-3 RS-3 RS-3 RS-3 RS-3 RS-3 RS-3 RS-3 | 10 SOUTH CHICAGO 10 CALUMET HEIGHTS 10 EAST SIDE 10 SOUTH CHICAGO | Unverified Unverified Partially Verified Partially Verified Unverified | | |
| 26-05-105-034-0000 26-06-422-002-0000 26-18-205-032-0000 26-05-106-010-0000 26-30-306-021-0000 25-13-206-025-0000 25-13-206-026-0000 25-13-206-026-0000 21-31-428-006-0000 21-31-428-006-0000 21-31-428-006-0000 21-31-428-006-0000 26-06-211-007-0000 26-06-211-007-0000 26-06-210-038-0000 26-07-164-005-0000 26-07-164-005-0000 26-07-164-005-0000 26-05-100-0000 26-05-100-0000 26-05-100-00000 26-05-100-00000 26-05-100-00000 26-05-100-000000 26-05-100-0000000000000000000000000000000 | 8926 S MACKINAW AVE 2917 E 94TH ST 10716 S BUFFALO AVE 8927 S MACKINAW AVE 2942 E 127TH ST 8804 S MACKINAW AVE 10706 S TORRENCE AVE 3214 E 93RD ST 8826 S MACKINAW AVE 8615 S BALTIMORE AVE 8458 S BUFFALO AVE 8815 S BOUSTON AVE 8028 E 127TH ST 8952 S COMMERCIAL AVE 8820 S MACKINAW AVE 10825 S BURLEY AVE 10049 S EWING AVE 8928 S MACKINAW AVE 10112 S COMMERCIAL AVE 8810 S HOUSTON AVE 8928 S MACKINAW AVE 10112 S COMMERCIAL AVE 8810 S HOUSTON AVE 8928 S MACKINAW AVE 10112 S COMMERCIAL AVE 8826 S BALTIMORE AVE 8810 S HOUSTON AVE 8755 S BURLEY AVE 8630 S BALTIMORE AVE 8925 S MACKINAW AVE 8025 S MACKINAW AVE 8025 S MACKINAW AVE 8025 S MACKINAW AVE 8025 S BURLEY AVE 8030 S BALTIMORE AVE 8030 S BALTIMORE AVE 8031 S BURLEY AVE 8032 S BURLEY AVE 8032 S BURLEY AVE 8032 S BURLEY AVE 8028 E 127TH ST 10845 S BURLEY AVE 8028 E 127TH ST 80227 E 92ND ST 80323 S BURLEY AVE | Owned by City | RS-2 M1-2 RS-2 RS-2 RS-2 RS-2 RS-2 C1-1 B2-2 RS-3 RS-2 RS-3 RS-2 M1-2 RS-2 RS-2 RS-3 RS-3 RS-3 RS-3 RS-3 RS-3 RS-3 RS-2 RS-2 RS-2 RS-2 RS-2 RS-2 RS-2 RS-3 RS-2 RS-2 RS-2 RS-3 RS-2 RS-3 RS-3 RS-4 RS-2 RS-2 RS-3 RS-2 RS-3 RS-2 RS-3 RS-2 RS-3 RS-3 RS-3 RS-3 RS-3 RS-2 RS-3 RS-3 RS-3 RS-3 RS-3 RS-3 RS-3 RS-3 | 10 SOUTH CHICAGO 10 CALUMET HEIGHTS 10 EAST SIDE 10 SOUTH CHICAGO | Unverified Unverified Partially Verified Partially Verified Unverified | | |
| 26-05-105-034-0000 26-06-422-002-0000 26-18-205-032-0000 26-05-106-010-0000 26-30-306-021-0000 25-30-306-021-0000 25-13-206-026-0000 25-13-206-026-0000 25-13-206-026-0000 21-31-428-006-0000 21-31-428-006-0000 21-31-205-045-0000 26-06-211-007-0000 26-06-211-007-0000 26-06-210-038-0000 26-08-117-001-0000 26-08-117-001-0000 26-05-105-035-0000 26-05-105-035-0000 21-31-412-004-0000 26-05-100-006-0000 21-31-427-029-0000 26-05-100-0000 26-05-100-00000 26-05-100-00000 26-05-100-00000 26-05-100-00000 26-05-100-000000 26-05-100-000000 26-05-100-000000 26-05-100-0000000 26-05-100-0000000000000000000000000000000 | 8926 S MACKINAW AVE 2917 E 94TH ST 10716 S BUFFALO AVE 8927 S MACKINAW AVE 2942 E 127TH ST 8804 S MACKINAW AVE 10706 S TORRENCE AVE 3214 E 93RD ST 8226 S MACKINAW AVE 8015 S BALTIMORE AVE 8415 S BALTIMORE AVE 8458 S BUFFALO AVE 8415 S BALTIMORE AVE 8428 S BUFFALO AVE 8928 S COMMERCIAL AVE 8920 S MACKINAW AVE 10825 S BURLEY AVE 10049 S EWING AVE 8928 S MACKINAW AVE 10112 S COMMERCIAL AVE 8426 S BALTIMORE AVE 8426 S BALTIMORE AVE 8430 S BURLEY AVE 10112 S COMMERCIAL AVE 8426 S BALTIMORE AVE 8426 S BALTIMORE AVE 8430 S BURLEY AVE 8430 S BURLEY AVE 8430 S BURLEY AVE 8432 S MACKINAW AVE 8421 S MACKINAW AVE 8422 S MACKINAW AVE 8422 S MACKINAW AVE 8423 S BURLEY AVE 8432 S BURLEY AVE 8433 S BURLEY AVE 8431 S BURLEY AVE 8441 S BURLEY AVE | Owned by City | RS-2 M1-2 RS-2 RS-2 RS-2 RS-2 RS-2 RS-3 RS-3 RS-3 RS-3 RS-2 M1-2 M1-1 RS-2 RS-3 RS-2 RS-2 RS-3 RS-2 RS-2 RS-3 RT-4 RS-3 RS-2 RS-2 RS-3 RT-4 RS-2 RS-2 RS-2 RS-2 RS-3 RT-4 RS-2 RS-2 RS-2 RS-2 RS-2 RS-2 RS-2 RS-3 RT-4 RS-2 RS-2 RS-2 RS-3 RT-4 RS-2 RS-2 RS-3 RT-4 RS-2 RS-2 RS-2 RS-3 RT-4 RS-3 RT-4 RS-3 RT-4 RS-2 RS-2 RS-3 RT-4 RS-3 RT-4 RS-2 RS-2 RS-2 RS-2 RS-3 RT-4 RS-3 RS-2 RS-2 RS-3 RS-2 RS-3 RS-3 RS-3 RS-3 RS-3 RS-3 RS-3 RS-3 | 10 SOUTH CHICAGO 10 CALUMET HEIGHTS 10 EAST SIDE 10 SOUTH CHICAGO 10 SOUTH DEERING 10 SOUTH CHICAGO 10 HEGEWISCH 10 SOUTH CHICAGO 10 HEGEWISCH 10 SOUTH CHICAGO | Unverified Unverified Partially Verified Partially Verified Unverified | | |
| 26-05-105-034-0000 26-06-422-002-0000 26-03-106-010-0000 26-03-306-021-0000 25-03-306-021-0000 25-03-306-021-0000 25-13-206-026-0000 25-13-206-026-0000 25-13-206-026-0000 21-31-428-006-0000 21-31-428-006-0000 21-31-428-006-0000 26-06-211-007-0000 26-06-216-038-0000 26-05-103-029-0000 26-05-103-029-0000 26-05-105-038-0000 26-05-105-038-0000 26-05-105-038-0000 26-05-105-038-0000 26-05-106-00000 26-05-106-00000 26-05-106-00000 26-05-106-000000 26-05-106-0000000 26-05-106-00000000 26-05-106-0000000000000000000000000000000 | 8926 S MACKINAW AVE 2917 E 94TH ST 10716 S BUFFALO AVE 8927 S MACKINAW AVE 2942 E 127TH ST 8804 S MACKINAW AVE 10706 S TORRENCE AVE 3214 E 93RD ST 8826 S MACKINAW AVE 8615 S BALTIMORE AVE 8458 S BUFFALO AVE 8817 S HOUSTON AVE 3028 E 127TH ST 8925 S COMMERCIAL AVE 8820 S MACKINAW AVE 10825 S BURLEY AVE 10049 S EWING AVE 8928 S MACKINAW AVE 10112 S COMMERCIAL AVE 8810 S HOUSTON AVE 8928 S MACKINAW AVE 10112 S COMMERCIAL AVE 8810 S HOUSTON AVE 8928 S MACKINAW AVE 10112 S COMMERCIAL AVE 8810 S HOUSTON AVE 8755 S BURLEY AVE 8630 S BALTIMORE AVE 8925 S MACKINAW AVE 10825 S MACKINAW AVE 10825 S MACKINAW AVE 8925 S MACKINAW AVE 8925 S MACKINAW AVE 8925 S MACKINAW AVE 8925 S MACKINAW AVE 3010 E 127TH ST 10845 S BURLEY AVE 10829 S BURLEY AVE | Owned by City | RS-2 M1-2 RS-2 RS-2 RS-2 RS-2 C1-1 RS-2 RS-2 RS-3 RS-2 RS-2 M1-2 RS-2 RS-3 RS-2 RS-3 RS-2 RS-3 RS-2 RS-3 RS-3 RS-2 RS-3 RS-2 RS-3 RS-2 RS-3 RS-2 RS-3 RS-2 RS-3 RS-2 RS-3 RS-2 RS-3 RS-2 RS-3 RS-2 RS-3 RS-2 RS-3 RS-2 RS-3 RS-2 RS-3 RS-2 RS-3 RS-2 RS-3 RS-2 RS-3 RS-2 RS-3 RS-2 RS-3 RS-2 RS-3 RS-2 RS-3 RS-2 RS-3 RS-2 RS-3 RS-2 RS-3 RS-2 RS-3 RS-2 RS-3 RS-2 RS-3 RS-3 RS-2 RS-3 RS-3 RS-3 RS-3 RS-3 RS-3 RS-3 RS-3 | 10 SOUTH CHICAGO 10 CALUMET HEIGHTS 10 EAST SIDE 10 SOUTH CHICAGO | Unverified Partially Verified Partially Verified Partially Verified Unverified | | |
| 26-05-105-034-0000 26-06-422-002-0000 26-18-205-032-0000 26-05-106-010-0000 26-30-306-021-0000 25-13-206-025-0000 25-13-206-025-0000 25-13-206-026-0000 21-31-2428-006-0000 21-31-428-006-0000 21-31-428-006-0000 25-30-400-031-0000 26-06-211-007-0000 26-06-211-007-0000 26-06-210-038-0000 26-07-164-005-0000 26-07-164-005-0000 26-07-164-005-0000 26-07-164-005-0000 26-07-164-005-0000 26-07-164-005-0000 26-07-164-005-0000 26-07-164-005-0000 26-07-164-005-0000 26-07-164-005-0000 26-07-164-005-0000 26-07-164-005-0000 26-07-100-00000 26-07-100-00000 26-07-100-00000 26-07-100-00000 26-07-100-00000 26-07-100-00000 26-07-100-00000 26-07-100-000000 26-07-100-0000000000000000000000000000000 | 8926 S MACKINAW AVE 2917 E 94TH ST 10716 S BUFFALO AVE 8927 S MACKINAW AVE 2942 E 127TH ST 8804 S MACKINAW AVE 10706 S TORRENCE AVE 3214 E 93RD ST 8826 S MACKINAW AVE 8615 S BALTIMORE AVE 8816 S BALTIMORE AVE 8815 S BUFFALO AVE 8817 S HOUSTON AVE 8028 E 127TH ST 9952 S COMMERCIAL AVE 8820 S MACKINAW AVE 10825 S BURLEY AVE 10049 S EWING AVE 8928 S MACKINAW AVE 10112 S COMMERCIAL AVE 8810 S HOUSTON AVE 8928 S MACKINAW AVE 10112 S COMMERCIAL AVE 8810 S HOUSTON AVE 8928 S MACKINAW AVE 10112 S COMMERCIAL AVE 8810 S HOUSTON AVE 8925 S MACKINAW AVE 10112 S COMMERCIAL AVE 8735 S BURLEY AVE 8030 S BALTIMORE AVE 8925 S MACKINAW AVE 80310 E 127TH ST 10845 S BURLEY AVE 10829 S BURLEY AVE 108323 S BURLEY AVE 108323 S BURLEY AVE 108323 S BURLEY AVE 108323 S BURLEY AVE | Owned by City | RS-2 M1-2 RS-2 RS-2 RS-2 RS-2 RS-2 C1-1 B2-2 RS-3 RS-2 RS-3 RS-2 RS-2 RS-2 RS-3 RS-3 RS-3 RS-3 RS-3 RS-3 RS-3 RS-2 RS-2 RS-2 RS-2 RS-2 RS-2 RS-2 RS-2 | 10 SOUTH CHICAGO 10 CALUMET HEIGHTS 10 EAST SIDE 10 SOUTH CHICAGO | Unverified Unverified Partially Verified Partially Verified Unverified Partially Verified Unverified Partially Verified Unverified | | |
| 26-05-105-034-0000 26-06-422-002-0000 26-18-205-032-0000 26-05-106-010-0000 26-30-306-021-0000 25-31-306-021-0000 25-13-206-026-0000 25-13-206-026-0000 25-13-206-026-0000 21-31-2205-045-0000 26-06-211-007-0000 26-30-400-031-0000 26-06-211-007-0000 26-08-117-001-0000 26-08-117-001-0000 26-08-117-001-0000 26-05-100-00000 21-31-412-004-0000 26-05-100-0000 21-31-412-004-0000 26-05-100-00000 21-31-412-004-0000 26-05-100-00000 21-31-412-004-0000 26-05-100-00000 21-31-412-004-0000 26-05-100-000000 26-05-100-000000 26-05-100-0000000 26-05-100-0000000 26-05-100-0000000000000000000000000000000 | 8926 S MACKINAW AVE 2917 E 94TH ST 10716 S BUFFALO AVE 8927 S MACKINAW AVE 2942 E 127TH ST 8804 S MACKINAW AVE 10706 S TORRENCE AVE 3214 E 93RD ST 8226 S MACKINAW AVE 8015 S BALTIMORE AVE 8415 S BALTIMORE AVE 8458 S BUFFALO AVE 8520 S MACKINAW AVE 10825 S BURLEY AVE 10049 S EWING AVE 8928 S MACKINAW AVE 10112 S COMMERCIAL AVE 8426 S BALTIMORE AVE 8426 S BALTIMORE AVE 8430 S BUSTEY AVE 10112 S COMMERCIAL AVE 8426 S BALTIMORE AVE 8425 S MACKINAW AVE 10112 S COMMERCIAL AVE 8426 S BALTIMORE AVE 8430 S BURLEY AVE 8630 S BALTIMORE AVE 8630 S BURLEY AVE 8630 S BURLEY AVE 8630 S BURLEY AVE 8631 S BURLEY AVE 8632 S BURLEY AVE 8632 S BURLEY AVE 8723 S BURLEY AVE | Owned by City | RS-2 M1-2 RS-2 RS-2 RS-2 RS-2 RS-2 RS-3 RS-3 RS-3 RS-2 B1-2 M1-2 M1-1 RS-2 RS-3 RS-2 RS-2 RS-3 RS-2 RS-2 RS-3 RT-4 RS-3 RS-2 RS-2 RS-2 RS-3 RT-4 RS-3 RS-2 RS-2 RS-2 RS-2 RS-2 RS-2 RS-3 RT-4 RS-3 RS-2 RS-2 RS-2 RS-3 RT-4 RS-3 RS-2 RS-2 RS-3 RT-4 RS-3 RS-2 RS-3 RT-4 RS-3 RS-2 RS-3 RT-4 RS-3 RS-2 RS-3 RS-2 RS-3 RS-3 RS-3 RS-3 RS-3 RS-2 RS-3 RS-2 RS-3 RS-2 RS-3 RS-2 RS-3 RS-2 RS-3 RS-3 RS-3 RS-2 RS-3 RS-3 RS-2 RS-3 RS-3 RS-3 RS-3 RS-3 RS-3 RS-3 RS-3 | 10 SOUTH CHICAGO 10 CALUMET HEIGHTS 10 EAST SIDE 10 SOUTH CHICAGO 10 SOUTH DEERING 10 SOUTH CHICAGO | Unverified Unverified Partially Verified Partially Verified Unverified Partially Verified Unverified | | |
| 26-05-105-034-0000 26-06-422-002-0000 26-03-106-010-0000 26-03-306-021-0000 26-03-306-021-0000 25-03-20-0000 25-103-025-0000 25-13-206-026-0000 26-06-413-033-0000 26-06-413-033-0000 21-31-428-006-0000 21-31-428-006-0000 26-06-211-007-0000 26-06-210-0000 26-06-210-0000 26-05-103-029-0000 26-05-103-029-0000 26-05-105-035-0000 26-05-105-035-0000 26-05-106-0000 26-05-106-0000 26-05-106-0000 26-05-106-0000 26-05-106-0000 26-05-106-0000 26-05-106-00000 26-05-106-00000 26-05-106-000000 26-05-106-0000000 26-05-106-00000000 26-05-106-0000000000000000000000000000000 | 8926 S MACKINAW AVE 2917 E 94TH ST 10716 S BUFFALO AVE 8927 S MACKINAW AVE 2942 E 127TH ST 8804 S MACKINAW AVE 10706 S TORRENCE AVE 3214 E 93RD ST 8826 S MACKINAW AVE 8615 S BALTIMORE AVE 8458 S BUFFALO AVE 8817 S HOUSTON AVE 3028 E 127TH ST 8952 S COMMERCIAL AVE 8820 S MACKINAW AVE 10825 S BURLEY AVE 10049 S EWING AVE 8928 S MACKINAW AVE 10112 S COMMERCIAL AVE 8826 S BURLEY AVE 10328 S BURLEY AVE 1049 S EWING AVE 8810 S HOUSTON AVE 8755 S BURLEY AVE 8630 S BALTIMORE AVE 8925 S MACKINAW AVE 10127 S COMMERCIAL AVE 8826 S BURLEY AVE 10829 S MACKINAW AVE 8925 S BURLEY AVE 8925 S BURLEY AVE 10829 S BURLEY AVE 8311 S BURLEY AVE 8350 S BUFFALO AVE 3058 E 93RD ST 9610 S AVENUE M 10758 S TORRENCE AVE 639 S BALTIMORE AVE 10534 S HOXIE AVE | Owned by City | RS-2 M1-2 RS-2 RS-2 RS-2 RS-2 C1-1 B2-2 RS-3 RS-2 RS-3 RS-2 RS-2 M1-1 RS-2 RS-2 RS-3 RS-2 RS-2 RS-2 RS-2 RS-3 RS-2 RS-2 RS-2 RS-3 RS-2 RS-2 RS-3 RS-2 RS-2 RS-2 RS-3 RS-2 RS-2 RS-2 RS-3 RS-2 RS-2 RS-2 RS-2 RS-3 RS-2 RS-2 RS-3 RS-2 RS-2 RS-3 RS-2 RS-3 RS-2 RS-3 RS-2 RS-3 RS-2 RS-3 RS-2 RS-3 RS-2 RS-2 RS-3 RS-2 RS-3 RS-2 RS-3 RS-2 RS-2 RS-3 RS-2 RS-2 RS-2 RS-3 RS-2 RS-2 RS-2 RS-2 RS-2 RS-2 RS-2 RS-2 | 10 SOUTH CHICAGO 10 CALUMET HEIGHTS 10 EAST SIDE 10 SOUTH CHICAGO | Unverified Unverified Partially Verified Partially Verified Unverified | | |
| 26-05-105-034-0000 26-06-422-002-0000 26-18-205-032-0000 26-35-106-010-0000 26-33-306-021-0000 25-33-206-025-0000 25-13-206-026-0000 25-13-206-026-0000 21-31-228-006-0000 21-31-428-006-0000 21-31-428-006-0000 25-31-408-0000 26-06-210-0000 26-06-210-0000 26-06-210-0000 26-06-210-0000 26-06-210-0000 26-06-210-0000 26-05-103-0000 26-05-103-0000 26-05-103-0000 26-05-103-0000 26-05-103-0000 26-05-103-0000 26-05-103-0000 26-05-103-0000 26-05-103-0000 26-05-103-00000 26-05-103-00000 26-05-103-00000 26-05-103-00000 26-05-103-00000 26-05-103-00000 26-05-103-00000 26-05-103-00000 26-05-103-00000 26-05-103-00000 26-05-103-00000 26-05-103-000000 26-05-103-00000000000000000000000000000000 | 8926 S MACKINAW AVE 2917 E 94TH ST 10716 S BUFFALO AVE 8927 S MACKINAW AVE 2942 E 127TH ST 8804 S MACKINAW AVE 10706 S TORRENCE AVE 3214 E 93RD ST 8826 S MACKINAW AVE 8215 S BALTIMORE AVE 8816 S BALTIMORE AVE 8817 S HOUSTON AVE 8028 E 127TH ST 8952 S COMMERCIAL AVE 8820 S MACKINAW AVE 10825 S BURLEY AVE 10049 S EWING AVE 8928 S MACKINAW AVE 10112 S COMMERCIAL AVE 8821 S HOUSTON AVE 8928 S MACKINAW AVE 10112 S COMMERCIAL AVE 8810 S HOUSTON AVE 8925 S MACKINAW AVE 10112 S COMMERCIAL AVE 8810 S HOUSTON AVE 8925 S MACKINAW AVE 10112 S COMMERCIAL AVE 8810 S HOUSTON AVE 8735 S BURLEY AVE 8030 S BALTIMORE AVE 8925 S MACKINAW AVE 8021 S MACKINAW AVE 8022 S MACKINAW AVE 8032 S BURLEY AVE 10829 S BURLEY AVE 8032 S BURLEY AVE 8032 S BURLEY AVE 8032 S BURLEY AVE 8031 S BURLEY AVE 8032 S BURLEY AVE 8032 S BURLEY AVE 8032 S BURLEY AVE 8031 S BURLEY AVE 8031 S BURLEY AVE 8031 S BURLEY AVE 8032 S BURLEY AVE 8031 S BURLEY AVE 8031 S BURFALO AVE 8035 S BUFFALO AVE 8039 S BURFALO AVE 8039 S BALTIMORE AVE 8039 S BURLEY AVE | Owned by City | RS-2 M1-2 RS-2 RS-2 RS-2 RS-2 RS-2 C1-1 B2-2 RS-3 RS-3 RS-3 RS-2 M1-1 RS-2 RS-2 RS-3 RS-3 RS-3 RS-3 RS-3 RS-2 RS-2 RS-2 RS-2 RS-2 RS-2 RS-2 RS-2 | 10 SOUTH CHICAGO 10 CALUMET HEIGHTS 10 EAST SIDE 10 SOUTH CHICAGO 10 SOUTH DEERING 10 SOUTH DEERING | Unverified Unverified Partially Verified Partially Verified Unverified | | |
| 26-05-105-034-0000 26-06-422-002-0000 26-03-106-010-0000 26-03-306-021-0000 26-03-306-021-0000 25-03-20-0000 25-103-025-0000 25-13-206-026-0000 26-06-413-033-0000 26-06-413-033-0000 21-31-428-006-0000 21-31-428-006-0000 26-06-211-007-0000 26-06-210-0000 26-06-210-0000 26-05-103-029-0000 26-05-103-029-0000 26-05-105-035-0000 26-05-105-035-0000 26-05-106-0000 26-05-106-0000 26-05-106-0000 26-05-106-0000 26-05-106-0000 26-05-106-0000 26-05-106-00000 26-05-106-00000 26-05-106-000000 26-05-106-0000000 26-05-106-00000000 26-05-106-0000000000000000000000000000000 | 8926 S MACKINAW AVE 2917 E 94TH ST 10716 S BUFFALO AVE 8927 S MACKINAW AVE 2942 E 127TH ST 8804 S MACKINAW AVE 10706 S TORRENCE AVE 3214 E 93RD ST 8826 S MACKINAW AVE 8615 S BALTIMORE AVE 8458 S BUFFALO AVE 8817 S HOUSTON AVE 3028 E 127TH ST 8952 S COMMERCIAL AVE 8820 S MACKINAW AVE 10825 S BURLEY AVE 10049 S EWING AVE 8928 S MACKINAW AVE 10112 S COMMERCIAL AVE 8826 S BURLEY AVE 10328 S BURLEY AVE 1049 S EWING AVE 8810 S HOUSTON AVE 8755 S BURLEY AVE 8630 S BALTIMORE AVE 8925 S MACKINAW AVE 10127 S COMMERCIAL AVE 8826 S BURLEY AVE 10829 S MACKINAW AVE 8925 S BURLEY AVE 8925 S BURLEY AVE 10829 S BURLEY AVE 8311 S BURLEY AVE 8350 S BUFFALO AVE 3058 E 93RD ST 9610 S AVENUE M 10758 S TORRENCE AVE 639 S BALTIMORE AVE 10534 S HOXIE AVE | Owned by City | RS-2 M1-2 RS-2 RS-2 RS-2 RS-2 C1-1 B2-2 RS-3 RS-2 RS-3 RS-2 RS-2 M1-1 RS-2 RS-2 RS-3 RS-2 RS-2 RS-2 RS-2 RS-3 RS-2 RS-2 RS-2 RS-3 RS-2 RS-2 RS-3 RS-2 RS-2 RS-2 RS-3 RS-2 RS-2 RS-2 RS-3 RS-2 RS-2 RS-2 RS-2 RS-3 RS-2 RS-2 RS-3 RS-2 RS-2 RS-3 RS-2 RS-3 RS-2 RS-3 RS-2 RS-3 RS-2 RS-3 RS-2 RS-3 RS-2 RS-2 RS-3 RS-2 RS-3 RS-2 RS-3 RS-2 RS-2 RS-3 RS-2 RS-2 RS-2 RS-3 RS-2 RS-2 RS-2 RS-2 RS-2 RS-2 RS-2 RS-2 | 10 SOUTH CHICAGO 10 CALUMET HEIGHTS 10 EAST SIDE 10 SOUTH CHICAGO | Unverified Unverified Partially Verified Partially Verified Unverified | | |
| 26-05-105-034-0000 26-06-422-002-0000 26-106-012-0000 26-30-306-021-0000 26-30-306-021-0000 25-31-306-021-0000 25-13-206-026-0000 25-13-206-026-0000 25-13-206-032-0000 21-31-428-006-0000 21-31-428-006-0000 26-30-400-031-0000 26-06-211-007-0000 26-08-117-001-0000 26-08-117-001-0000 26-08-117-001-0000 26-05-105-035-0000 26-05-105-035-0000 26-05-106-029-0000 21-31-412-004-0000 26-05-100-006-0000 26-05-100-006-0000 26-05-100-006-0000 26-05-100-006-0000 26-05-100-006-0000 26-05-100-006-0000 26-05-100-006-0000 26-05-100-006-0000 26-05-100-006-0000 26-05-100-006-0000 26-05-100-006-0000 26-05-100-006-0000 26-05-100-006-0000 26-05-100-006-0000 26-05-100-006-0000 26-05-100-006-0000 26-05-100-006-0000 26-05-100-006-0000 26-05-101-006-0000 26-05-101-006-0000 26-05-101-006-0000 26-05-101-006-0000 25-05-101-006-0000 25-05-101-006-0000 25-05-101-006-0000 25-05-101-006-0000 25-05-101-006-0000 25-05-101-006-0000 25-05-101-006-0000 25-05-101-006-0000 25-05-101-006-0000 25-05-101-006-0000 25-05-101-006-0000 25-05-101-006-0000 25-05-101-006-0000 25-05-101-006-0000 25-05-101-006-0000 25-05-101-006-0000 25-05-101-006-0000 25-05-101-006-0000 25-05-101-006-0000 25-05-101-006-0000 25-05-101-006-0000 25-05-101-006-0000 25-05-101-006-0000 25-05-101-006-0000 25-05-101-006-0000 25-05-101-006-0000 25-05-101-006-0000 25-05-101-006-0000 25-05-101-006-0000 25-05-101-006-0000 25-05-101-006-0000 25-05-101-006-0000 25-05-101-006-0000 25-05-101-006-0000 25-05-101-006-0000 25-05-101-006-0000 25-05-101-006-0000 25-05-101-006-0000 25-05-101-006-0000 25-05-101-006-0000 25-05-101-006-0000 25-05-101-006-0000 25-05-101-006-0000 25-05-101-006-0000 25-05-101-006-0000 | 8926 S MACKINAW AVE 2917 E 94TH ST 10716 S BUFFALO AVE 8927 S MACKINAW AVE 2942 E 127TH ST 8804 S MACKINAW AVE 10706 S TORRENCE AVE 3214 E 93RD ST 8226 S MACKINAW AVE 8015 S BALTIMORE AVE 8458 S BUFFALO AVE 8520 S MACKINAW AVE 10825 S DURLEY AVE 10049 S EWING AVE 8928 S MACKINAW AVE 10112 S COMMERCIAL AVE 8426 S BALTIMORE AVE 8426 S BALTIMORE AVE 8430 S HOUSTON AVE 8530 S BULEY AVE 8630 S BALTIMORE AVE 8630 S BALTIMORE AVE 8822 S MACKINAW AVE 10125 S MACKINAW AVE 10125 S MACKINAW AVE 8630 S BALTIMORE AVE 8822 S MACKINAW AVE 8630 S BURLEY AVE 8630 S BURLEY AVE 8631 S BURLEY AVE 8632 S BURLEY AVE 8723 S BURLEY AVE | Owned by City | RS-2 M1-2 RS-2 RS-2 RS-2 RS-2 RS-2 RS-3 RS-3 RS-3 RS-2 B1-2 M1-2 M1-1 RS-2 RS-2 RS-3 RS-2 RS-2 RS-3 RT-4 RS-3 RS-2 RS-2 RS-2 RS-2 RS-2 RS-2 RS-2 RS-2 | 10 SOUTH CHICAGO 10 CALUMET HEIGHTS 10 EAST SIDE 10 SOUTH CHICAGO 10 SOUTH DEERING 10 SOUTH CHICAGO 10 SOUTH | Unverified Unverified Partially Verified Partially Verified Unverified | | |
| 26-05-105-034-0000 26-06-422-002-0000 26-08-205-032-0000 26-05-106-010-0000 26-30-306-021-0000 25-05-103-025-0000 25-13-206-026-0000 25-13-206-026-0000 21-31-428-006-0000 21-31-428-006-0000 26-06-211-007-0000 26-06-211-007-0000 26-06-211-007-0000 26-05-103-029-0000 26-18-211-011-0000 26-05-105-035-0000 26-07-164-005-0000 21-31-422-009-0000 26-05-106-009-0000 26-05-106-009-0000 26-05-106-009-0000 26-05-106-009-0000 26-05-106-009-0000 26-05-106-009-0000 26-05-106-009-0000 26-05-106-009-0000 26-05-106-009-0000 26-05-106-009-0000 26-05-103-030-0000 26-05-103-030-0000 26-05-103-030-0000 26-05-103-030-0000 26-05-103-030-0000 26-05-103-030-0000 26-05-103-030-0000 26-05-103-030-0000 26-05-103-030-0000 26-05-103-030-0000 26-05-103-030-0000 26-05-133-026-0000 25-33-3206-0000 25-33-3206-0000 25-33-3206-0000 25-33-3206-0000 25-31-203-010000 25-31-203-010000 25-31-203-010000 25-31-203-010000 25-31-203-010000 25-31-203-010000 25-31-203-010000 25-31-203-0100000 25-31-203-0100000 25-31-203-0100000 25-31-203-0100000 25-31-203-0100000 25-31-203-0100000 25-31-203-0100000 25-31-203-01000000 25-31-203-0100000 25-31-203-0100000 25-31-203-01000000 25-31-203-01000000000000000000000000000000 | 8926 S MACKINAW AVE 2917 E 94TH ST 10716 S BUFFALO AVE 8927 S MACKINAW AVE 2942 E 127TH ST 8804 S MACKINAW AVE 10706 S TORRENCE AVE 3214 E 93RD ST 8826 S MACKINAW AVE 8615 S BALTIMORE AVE 8458 S BUFFALO AVE 8817 S HOUSTON AVE 8015 S BALTIMORE AVE 8818 S BUFFALO AVE 8810 S MACKINAW AVE 10825 S BURLEY AVE 10049 S EWING AVE 8820 S MACKINAW AVE 10112 S COMMERCIAL AVE 8810 S HOUSTON AVE 8825 S MACKINAW AVE 10112 S COMMERCIAL AVE 8810 S HOUSTON AVE 8810 S HOUSTON AVE 8825 S MACKINAW AVE 10112 S COMMERCIAL AVE 8810 S BULTIMORE AVE 8821 S MACKINAW AVE 10112 S EVENT AVE 10829 S BURLEY AVE 10830 S BUFFALO AVE 10830 S OOMMERCIAL AVE 10334 S COMMERCIAL AVE 10335 S COMMERCIAL AVE 10033 S COMMERCIAL AVE 10033 S COMMERCIAL AVE 100335 S COMMERCIAL AVE 10034 S COMMERCIAL AVE 10035 S SOOMMERCIAL AVE 10035 S COMMERCIAL AVE | Owned by City | RS-2 M1-2 RS-2 RS-2 RS-2 RS-2 C1-1 B2-2 RS-3 RS-3 RS-2 RS-2 M1-2 RS-2 RS-3 RS-3 RS-3 RS-3 RS-3 RS-3 RS-3 RS-2 RS-2 RS-2 RS-2 RS-3 RS-2 RS-2 RS-2 RS-3 RS-2 RS-3 RS-2 RS-3 RS-2 RS-3 RS-2 RS-3 RS-3 RS-3 RS-3 RS-3 RS-3 RS-3 RS-3 | 10 SOUTH CHICAGO 10 CALUMET HEIGHTS 10 EAST SIDE 10 SOUTH CHICAGO 10 SOUTH | Unverified Unverified Partially Verified Partially Verified Unverified | | |
| 26-05-105-034-0000 26-06-422-002-0000 26-08-205-032-0000 26-05-106-010-0000 26-30-306-021-0000 25-30-306-021-0000 25-31-206-026-0000 25-31-206-026-0000 21-31-226-045-0000 21-31-428-006-0000 21-31-428-006-0000 26-05-103-029-0000 26-05-103-029-0000 26-05-103-029-0000 26-05-103-029-0000 26-05-105-035-0000 26-05-105-035-0000 26-05-105-035-0000 26-05-105-035-0000 26-05-106-0000 26-05-106-0000 26-05-106-0000 26-05-106-0000 26-05-106-0000 26-05-106-0000 26-05-106-0000 26-05-106-0000 26-05-106-0000 26-05-106-00000 26-05-106-00000 26-05-103-030-0000 26-05-103-030-0000 26-05-103-030-0000 26-05-103-030-0000 26-05-103-030-0000 26-05-103-030-0000 26-05-103-030-0000 26-05-103-030-0000 26-05-130-030-0000 26-05-130-030-0000 26-05-130-030-0000 26-05-130-00000 26-05-130-00000 26-05-130-00000 26-05-130-00000 26-05-130-000000 26-05-105-005-00000 25-13-248-016-0000 25-13-248-016-0000 25-13-12-05-00000 25-13-12-05-00000 25-13-12-05-00000 25-13-12-05-00000 25-13-12-05-00000 25-13-12-05-00000 25-13-12-05-00000 25-13-12-05-00000 25-13-12-05-00000 25-13-12-05-00000 25-13-12-05-00000 25-13-12-05-00000 25-13-12-05-00000 25-13-12-05-00000 25-13-12-05-00000 25-13-12-05-00000 25-13-12-05-00000 25-13-12-05-00000 25-13-12-05-00000 25-13-12-05-00000 25-13-12-05-00000 25-13-12-05-00000 25-13-12-05-00000 25-13-12-05-00000 25-13-12-05-00000 25-13-12-05-000000 25-13-12-05-00000 25-13-12-05-00000 25-13-12-05-00000 25-13-12-05-00000 25-13-12-05-00000 25-13-12-05-00000 25-13-12-05-0000000 25-13-12-05-000000000000000000000000000000000 | 8926 S MACKINAW AVE 2917 E 94TH ST 10716 S BUFFALO AVE 8927 S MACKINAW AVE 2942 E 127TH ST 8804 S MACKINAW AVE 10706 S TORRENCE AVE 3214 E 93RD ST 8826 S MACKINAW AVE 8615 S BALTIMORE AVE 8816 S BALTIMORE AVE 8817 S HOUSTON AVE 8028 E 127TH ST 8952 S COMMERCIAL AVE 8820 S MACKINAW AVE 10825 S BURLEY AVE 10049 S EWING AVE 8928 S MACKINAW AVE 10112 S COMMERCIAL AVE 8821 S HOUSTON AVE 8928 S MACKINAW AVE 10112 S COMMERCIAL AVE 8810 S HOUSTON AVE 8928 S MACKINAW AVE 10112 S COMMERCIAL AVE 8810 S HOUSTON AVE 8925 S MACKINAW AVE 10112 S COMMERCIAL AVE 8810 S HOUSTON AVE 8735 S BURLEY AVE 8030 S BALTIMORE AVE 8925 S MACKINAW AVE 80310 E 127TH ST 10845 S BURLEY AVE 10829 S BURLEY AVE 10830 S BURLEY AVE 10630 S BALTIMORE AVE 10930 S BORFALO AVE 10930 S BORFALO AVE 10930 S BORFALO AVE 10931 S DORMERCIAL AVE 10931 S DURLEY AVE 10931 S BURLEY AVE 10932 S BURLEY AVE 10933 S COMMERCIAL AVE 10931 S DURLEY AVE 10931 S DURLEY AVE | Owned by City | RS-2 M1-2 RS-2 RS-2 RS-2 RS-2 RS-2 C1-1 RS-2 RS-3 RS-3 RS-2 RS-2 RS-2 RS-3 RS-3 RS-3 RS-3 RS-3 RS-3 RS-2 RS-2 RS-2 RS-2 RS-2 RS-3 RS-2 RS-2 RS-2 RS-3 RS-2 RS-3 RS-2 RS-2 RS-2 RS-3 RS-3 RS-2 RS-3 RS-3 RS-3 RS-2 RS-2 RS-3 RS-3 RS-3 RS-3 RS-3 RS-3 RS-2 RS-3 RS-3 RS-3 RS-3 RS-3 RS-3 RS-3 RS-3 | 10 SOUTH CHICAGO 10 CALUMET HEIGHTS 10 EAST SIDE 10 SOUTH CHICAGO | Unverified Unverified Partially Verified Partially Verified Unverified | | |
| 26-05-105-034-0000 26-06-422-002-0000 26-18-205-032-0000 26-30-106-010-0000 26-30-306-021-0000 25-31-206-025-0000 25-31-206-025-0000 25-31-206-026-0000 21-31-428-006-0000 21-31-428-006-0000 26-30-400-031-0000 26-30-400-031-0000 26-30-400-031-0000 26-30-400-031-0000 26-30-400-031-0000 26-05-103-029-0000 26-05-103-029-0000 26-05-103-029-0000 26-05-103-029-0000 26-05-103-029-0000 26-05-103-029-0000 26-05-103-039-0000 26-05-100-0000 26-05-100-00000 26-05-100-0000 26-05-100-0000 26-05-100-0000 26-05-100-0000 26-05-100-0000 26-05-100-0000 26-05-100-0000 26-05-100-0000 26-05-100-00000 26-05-100-0000000 26-05-100-00000000 26-05-100-0000000000000000000000000000000 | 8926 S MACKINAW AVE 2917 E 94TH ST 10716 S BUFFALO AVE 8927 S MACKINAW AVE 2942 E 127TH ST 8804 S MACKINAW AVE 10706 S TORRENCE AVE 3214 E 93RD ST 8826 S MACKINAW AVE 8615 S BALTIMORE AVE 8816 S BALTIMORE AVE 8817 S HOUSTON AVE 8828 S BUFFALO AVE 8817 S HOUSTON AVE 10825 S BURLEY AVE 10049 S EWING AVE 8928 S MACKINAW AVE 10112 S COMMERCIAL AVE 8820 S MACKINAW AVE 10112 S COMMERCIAL AVE 8810 S HOUSTON AVE 8928 S MACKINAW AVE 10112 S COMMERCIAL AVE 8825 S BURLEY AVE 10112 S COMMERCIAL AVE 8826 S BALTIMORE AVE 8810 S HOUSTON AVE 8755 S BURLEY AVE 8030 S BALTIMORE AVE 8821 S MACKINAW AVE 8031 S BALTIMORE AVE 8032 S BURLEY AVE 10829 S BURLEY AVE 10829 S BURLEY AVE 10829 S BURLEY AVE 10829 S BURLEY AVE 10830 S BURLEY AVE 8031 S BAURLEY AVE 10540 S MARQUETTE AVE 80350 S BUFFALO AVE 8039 S BURLEY AVE | Owned by City | RS-2 M1-2 RS-2 RS-2 RS-2 RS-2 RS-2 RS-3 RS-2 RS-3 RS-3 RS-2 M1-2 RS-2 RS-3 RS-3 RS-3 RS-3 RS-3 RS-2 RS-2 RS-2 RS-2 RS-2 RS-2 RS-2 RS-2 | 10 SOUTH CHICAGO 10 CALUMET HEIGHTS 10 EAST SIDE 10 SOUTH CHICAGO 10 HEGEWISCH 10 SOUTH CHICAGO 10 HEGEWISCH 10 SOUTH CHICAGO 10 HEGEWISCH 10 SOUTH CHICAGO 10 SOUTH CHICAGO 10 SOUTH CHICAGO 10 HEGEWISCH 10 SOUTH CHICAGO 10 SOUTH CHICAGO | Unverified Unverified Partially Verified Partially Verified Unverified | | |
| 26-05-105-034-0000 26-06-422-002-0000 26-03-106-010-0000 26-30-306-021-0000 26-30-306-021-0000 25-13-206-025-0000 25-13-206-025-0000 25-13-206-025-0000 25-13-206-025-0000 21-31-428-005-0000 21-31-428-005-0000 26-30-400-031-0000 26-30-400-031-0000 26-30-400-031-0000 26-31-0000 26-31-0000 26-31-0000 26-31-0000 26-31-0000 26-31-0000 26-31-0000 26-31-0000 26-31-0000 26-31-0000 26-31-0000 26-31-0000 26-31-0000 26-31-0000 26-31-0000 26-31-0000 26-31-0000 26-31-0000 26-31-0000 26-31-0000 26-31-0000 26-31-0000 26-31-0000 26-31-0000 26-31-00000 26-31-00000 26-31-00000 26-31-00000 26-31-000000 26-31-00000000000000000000000000000000000 | 8926 S MACKINAW AVE 2917 E 94TH ST 10716 S BUFFALO AVE 8927 S MACKINAW AVE 2942 E 127TH ST 8804 S MACKINAW AVE 10706 S TORRENCE AVE 3214 E 93RD ST 8826 S MACKINAW AVE 8615 S BALTIMORE AVE 8815 S BALTIMORE AVE 8817 S HOUSTON AVE 8028 E 127TH ST 8925 S COMMERCIAL AVE 8820 S MACKINAW AVE 10825 S BURLEY AVE 10049 S EWING AVE 8928 S MACKINAW AVE 10112 S COMMERCIAL AVE 8810 S HOUSTON AVE 8928 S MACKINAW AVE 10112 S COMMERCIAL AVE 8810 S HOUSTON AVE 8928 S MACKINAW AVE 10112 S COMMERCIAL AVE 8810 S HOUSTON AVE 8755 S BURLEY AVE 8030 S BALTIMORE AVE 8925 S MACKINAW AVE 10112 S COMMERCIAL AVE 8810 S BURLEY AVE 8030 S BUTIMORE AVE 8925 S MACKINAW AVE 10829 S BURLEY AVE 10328 E 127TH ST 10845 S BURLEY AVE 10829 S BURLEY AVE 10830 S BUTFALO AVE 8311 S BURLEY AVE 10536 S SOMRENCE AVE 8350 S BUTFALO AVE 10534 S HONSE AVE 10534 S HONSE AVE 10033 S COMMERCIAL AVE 10033 S COMMERCIAL AVE 10033 S COMMERCIAL AVE 10033 S COMMERCIAL AVE 103458 S AVENUE L 10003 S BURLEY AVE 103458 S AVENUE L 10700 S BURLEY AVE | Owned by City | RS-2 M1-2 RS-2 RS-2 RS-2 RS-2 C1-1 RS-2 RS-3 RS-2 RS-3 RS-2 RS-2 RS-2 RS-2 RS-3 RS-3 RS-3 RS-3 RS-3 RS-3 RS-2 RS-2 RS-2 RS-2 RS-2 RS-2 RS-2 RS-2 | 10 SOUTH CHICAGO 10 CALUMET HEIGHTS 10 EAST SIDE 10 SOUTH CHICAGO | Unverified Unverified Partially Verified Partially Verified Unverified | | |
| 26-05-105-034-0000 26-06-422-002-0000 26-08-20-0000 26-03-106-010-0000 26-03-306-021-0000 26-03-306-021-0000 26-03-306-021-0000 26-03-30-30000 26-03-30-30000 26-03-30-30000 21-31-32-06-026-0000 21-31-428-006-0000 26-03-400-031-0000 26-05-103-029-0000 26-103-029-0000 26-103-029-0000 26-05-103-029-0000 26-05-103-029-0000 26-05-103-029-0000 26-05-103-029-0000 26-05-103-030-0000 26-05-103-030-0000 26-05-103-030-0000 26-05-103-030-0000 26-05-104-00000 26-05-104-00000 26-05-104-00000 26-05-104-00000 26-05-104-00000 26-05-103-030-00000 26-05-103-030-00000 26-05-103-030-00000 26-05-103-030-00000 26-05-103-030-00000 26-05-103-030-00000 26-05-103-030-00000 26-05-103-030-00000 26-05-103-030-00000 26-05-1103-0000000000000000000000000000000 | 8926 S MACKINAW AVE 2917 E 94TH ST 10716 S BUFFALO AVE 8927 S MACKINAW AVE 2942 E 127TH ST 8804 S MACKINAW AVE 10706 S TORRENCE AVE 3214 E 93RD ST 8826 S MACKINAW AVE 8615 S BALTIMORE AVE 8458 S BUFFALO AVE 8817 S HOUSTON AVE 3028 E 127TH ST 8952 S COMMERCIAL AVE 8820 S MACKINAW AVE 10825 S BURLEY AVE 10049 S EWING AVE 8928 S MACKINAW AVE 81012 S COMMERCIAL AVE 8820 S MACKINAW AVE 10112 S COMMERCIAL AVE 8820 S MACKINAW AVE 10112 S COMMERCIAL AVE 8821 S HOUSTON AVE 8928 S MACKINAW AVE 10112 S COMMERCIAL AVE 8826 S BALTIMORE AVE 8810 S HOUSTON AVE 8755 S BURLEY AVE 8030 S BALTIMORE AVE 8925 S MACKINAW AVE 3028 E 127TH ST 10845 S BURLEY AVE 10829 S BURLEY AVE 10821 S BURLEY AVE 10821 S BURLEY AVE 10823 S BURLEY AVE 10825 S BURLEY AVE 10825 S BURLEY AVE 10830 S BUFFALO AVE 10930 S BURLEY AVE 10930 S BURLEY AVE 10933 S COMMERCIAL AVE 10933 S COMMERCIAL AVE 10933 S BURLEY AVE 10935 S BURLEY AVE | Owned by City Ow | RS-2 M1-2 RS-2 RS-2 RS-2 RS-2 RS-2 RS-2 RS-3 RS-2 RS-3 RS-2 RS-2 RS-2 RS-2 RS-3 RS-3 RS-3 RS-3 RS-3 RS-2 RS-2 RS-2 RS-2 RS-2 RS-2 RS-2 RS-2 | 10 SOUTH CHICAGO 10 CALUMET HEIGHTS 10 EAST SIDE 10 SOUTH CHICAGO 10 HEGEWISCH 10 SOUTH CHICAGO | Unverified Unverified Partially Verified Partially Verified Unverified | | |
| 26-05-105-034-0000 26-06-422-002-0000 26-03-106-010-0000 26-30-306-021-0000 26-30-306-021-0000 25-13-206-025-0000 25-13-206-025-0000 25-13-206-025-0000 25-13-206-025-0000 21-31-428-005-0000 21-31-428-005-0000 26-30-400-031-0000 26-30-400-031-0000 26-30-400-031-0000 26-31-0000 26-31-0000 26-31-0000 26-31-0000 26-31-0000 26-31-0000 26-31-0000 26-31-0000 26-31-0000 26-31-0000 26-31-0000 26-31-0000 26-31-0000 26-31-0000 26-31-0000 26-31-0000 26-31-0000 26-31-0000 26-31-0000 26-31-0000 26-31-0000 26-31-0000 26-31-0000 26-31-0000 26-31-00000 26-31-00000 26-31-00000 26-31-00000 26-31-000000 26-31-00000000000000000000000000000000000 | 8926 S MACKINAW AVE 2917 E 94TH ST 10716 S BUFFALO AVE 8927 S MACKINAW AVE 2942 E 127TH ST 8804 S MACKINAW AVE 10706 S TORRENCE AVE 3214 E 93RD ST 8826 S MACKINAW AVE 8615 S BALTIMORE AVE 8815 S BALTIMORE AVE 8817 S HOUSTON AVE 8028 E 127TH ST 8925 S COMMERCIAL AVE 8820 S MACKINAW AVE 10825 S BURLEY AVE 10049 S EWING AVE 8928 S MACKINAW AVE 10112 S COMMERCIAL AVE 8810 S HOUSTON AVE 8928 S MACKINAW AVE 10112 S COMMERCIAL AVE 8810 S HOUSTON AVE 8928 S MACKINAW AVE 10112 S COMMERCIAL AVE 8810 S HOUSTON AVE 8755 S BURLEY AVE 8030 S BALTIMORE AVE 8925 S MACKINAW AVE 10112 S COMMERCIAL AVE 8810 S BURLEY AVE 8030 S BUTIMORE AVE 8925 S MACKINAW AVE 10829 S BURLEY AVE 10328 E 127TH ST 10845 S BURLEY AVE 10829 S BURLEY AVE 10830 S BUTFALO AVE 8311 S BURLEY AVE 10536 S SOMRENCE AVE 8350 S BUTFALO AVE 10534 S HONSE AVE 10534 S HONSE AVE 10033 S COMMERCIAL AVE 10033 S COMMERCIAL AVE 10033 S COMMERCIAL AVE 10033 S COMMERCIAL AVE 103458 S AVENUE L 10003 S BURLEY AVE 103458 S AVENUE L 10700 S BURLEY AVE | Owned by City | RS-2 M1-2 RS-2 RS-2 RS-2 RS-2 C1-1 RS-2 RS-3 RS-2 RS-3 RS-2 RS-2 RS-2 RS-2 RS-3 RS-3 RS-3 RS-3 RS-3 RS-3 RS-2 RS-2 RS-2 RS-2 RS-2 RS-2 RS-2 RS-2 | 10 SOUTH CHICAGO 10 CALUMET HEIGHTS 10 EAST SIDE 10 SOUTH CHICAGO | Unverified Unverified Partially Verified Partially Verified Unverified | | |

| 21-32-209-013-0000 | 8535 S BURLEY AVE | Owned by City - | RT-4 | 10 SOUTH CHICAGO | Partially Verified | - |
|--------------------|------------------------|-----------------|--------|--------------------|--------------------|--------------|
| 26-30-301-060-0000 | 12625 S SAGINAW AVE | Owned by City - | RS-2 | 10 HEGEWISCH | Unverified | |
| 21-32-205-020-0000 | 8453 S BURLEY AVE | Owned by City - | RT-4 | 10 SOUTH CHICAGO | Partially Verified | - |
| 26-05-103-028-0000 | 8812 S MACKINAW AVE | Owned by City - | RS-2 | 10 SOUTH CHICAGO | Unverified | _ |
| 26-31-401-048-0000 | 13504 S BRAINARD AVE | Owned by City - | PMD 6 | 10 HEGEWISCH | Unverified | _ |
| 26-05-103-031-0000 | 8824 S MACKINAW AVE | Owned by City - | RS-2 | 10 SOUTH CHICAGO | Unverified | |
| 26-05-105-036-0000 | 8930 S MACKINAW AVE | Owned by City - | RS-2 | 10 SOUTH CHICAGO | Unverified | |
| | | | | | | |
| 26-06-204-003-0000 | 8707 S HOUSTON AVE | Owned by City - | RS-3 | 10 SOUTH CHICAGO | Unverified | - |
| 26-19-206-023-0000 | 11702 S BUFFALO AVE | Owned by City - | PMD 6 | 10 HEGEWISCH | Unverified | - |
| 26-18-211-020-0000 | 10849 S BURLEY AVE | Owned by City - | M1-2 | 10 EAST SIDE | Unverified | - |
| 26-30-306-012-0000 | 12645 S EXCHANGE AVE | Owned by City - | RS-2 | 10 SOUTH DEERING | Unverified | - |
| 25-13-206-046-0000 | 10754 S TORRENCE AVE | Owned by City - | C1-1 | 10 SOUTH DEERING | Unverified | - |
| 21-31-428-007-0000 | 8619 S BALTIMORE AVE | Owned by City - | RS-3 | 10 SOUTH CHICAGO | Unverified | = = |
| 25-13-206-025-0000 | 10702 S TORRENCE AVE | Owned by City - | C1-1 | 10 SOUTH DEERING | Unverified | _ |
| 26-18-211-023-0000 | 10857 S BURLEY AVE | Owned by City - | M1-2 | 10 EAST SIDE | Unverified | _ |
| 26-05-310-024-0000 | 3600 E 96TH ST | Owned by City - | C1-2 | 10 EAST SIDE | Unverified | |
| 26-05-102-051-0000 | 3246 E 89TH ST | Owned by City - | RT-4 | 10 SOUTH CHICAGO | Partially Verified | |
| | | | RS-2 | 10 SOUTH DEERING | Unverified | |
| 26-07-164-006-0000 | 10110 S COMMERCIAL AVE | Owned by City - | | | | - |
| 26-06-419-029-0000 | 9329 S BALTIMORE AVE | Owned by City - | M2-2 | 10 SOUTH CHICAGO | Partially Verified | - |
| 26-31-420-008-0000 | 13610 S AVENUE O | Owned by City - | M1-1 | 10 HEGEWISCH | Unverified | - |
| 21-32-205-041-0000 | 8448 S BUFFALO AVE | Owned by City - | RT-4 | 10 SOUTH CHICAGO | Partially Verified | - |
| 26-31-410-018-0000 | 13543 S BRANDON AVE | Owned by City - | B3-1 | 10 HEGEWISCH | Partially Verified | - |
| 26-18-206-011-0000 | 10727 S BUFFALO AVE | Owned by City - | RS-2 | 10 EAST SIDE | Unverified | - |
| 21-32-206-008-0000 | 8427 S BUFFALO AVE | Owned by City - | RT-4 | 10 SOUTH CHICAGO | Partially Verified | |
| 26-18-211-006-0000 | 10811 S BURLEY AVE | Owned by City - | M1-2 | 10 EAST SIDE | Unverified | - |
| 21-32-205-019-0000 | 8449 S BURLEY AVE | Owned by City - | RT-4 | 10 SOUTH CHICAGO | Unverified | _ |
| 26-08-107-033-0000 | 9948 S AVENUE M | Owned by City - | M1-1 | 10 EAST SIDE | Unverified | |
| 26-06-413-034-0000 | 3216 E 93RD ST | Owned by City - | B2-2 | 10 SOUTH CHICAGO | Partially Verified | |
| 26-06-413-037-0000 | | | | 10 SOUTH CHICAGO | | |
| | 3222 E 93RD ST | Owned by City - | B2-2 | | Partially Verified | - |
| 26-06-225-023-0000 | 9034 S BALTIMORE AVE | Owned by City - | RT-4 | 10 SOUTH CHICAGO | Unverified | - |
| 21-31-410-043-0000 | 8458 S ESCANABA AVE | Owned by City - | RS-3 | 10 SOUTH CHICAGO | Unverified | - |
| 21-32-208-026-0000 | 8546 S BURLEY AVE | Owned by City - | RT-4 | 10 SOUTH CHICAGO | Unverified | - |
| 21-32-200-036-0000 | 8336 S BURLEY AVE | Owned by City - | RT-4 | 10 SOUTH CHICAGO | Unverified | - |
| 26-18-211-008-0000 | 10819 S BURLEY AVE | Owned by City - | M1-2 | 10 EAST SIDE | Unverified | - |
| 26-05-109-024-0000 | 9020 S MACKINAW AVE | Owned by City - | RS-2 | 10 SOUTH CHICAGO | Unverified | |
| 21-32-208-012-0000 | 8512 S BURLEY AVE | Owned by City - | RT-4 | 10 SOUTH CHICAGO | Unverified | _ |
| 26-05-100-038-0000 | 8740 S BUFFALO AVE | Owned by City - | RS-2 | 10 SOUTH CHICAGO | Unverified | _ |
| 26-30-302-024-0000 | 12610 S MANISTEE AVE | Owned by City - | RS-2 | 10 HEGEWISCH | Unverified | |
| 21-32-200-034-0000 | 8332 S BURLEY AVE | Owned by City - | RT-4 | 10 SOUTH CHICAGO | Partially Verified | |
| 26-18-211-004-0000 | 10807 S BURLEY AVE | | | | | |
| | | Owned by City - | M1-2 | 10 EAST SIDE | Unverified | - |
| 26-06-210-011-0000 | 8829 S COMMERCIAL AVE | Owned by City - | B1-2 | 10 SOUTH CHICAGO | Unverified | - |
| 26-18-211-017-0000 | 10843 S BURLEY AVE | Owned by City - | M1-2 | 10 EAST SIDE | Unverified | - |
| 26-05-100-013-0000 | 8737 S BURLEY AVE | Owned by City - | RT-4 | 10 SOUTH CHICAGO | Unverified | - |
| 26-05-102-004-0000 | 8809 S BURLEY AVE | Owned by City - | RT-4 | 10 SOUTH CHICAGO | Unverified | - |
| 26-18-211-003-0000 | 10805 S BURLEY AVE | Owned by City - | M1-2 | 10 EAST SIDE | Unverified | - |
| 26-05-103-026-0000 | 8806 S MACKINAW AVE | Owned by City - | RS-2 | 10 SOUTH CHICAGO | Unverified | - |
| 26-18-211-021-0000 | 10851 S BURLEY AVE | Owned by City - | M1-2 | 10 EAST SIDE | Unverified | _ |
| 26-19-206-025-0000 | 11708 S BUFFALO AVE | Owned by City - | PMD 6 | 10 HEGEWISCH | Unverified | _ |
| 26-05-102-009-0000 | 8821 S BURLEY AVE | Owned by City - | RT-4 | 10 SOUTH CHICAGO | Partially Verified | |
| 26-06-204-005-0000 | 8713 S HOUSTON AVE | Owned by City - | RS-3 | 10 SOUTH CHICAGO | Unverified | |
| 26-18-211-010-0000 | 10823 S BURLEY AVE | Owned by City - | M1-2 | 10 EAST SIDE | | |
| | | | | | Unverified | - |
| 26-05-102-048-0000 | 3236 E 89TH ST | Owned by City - | RT-4 | 10 SOUTH CHICAGO | Partially Verified | - |
| 21-31-423-039-0000 | 2846 E 87TH ST | Owned by City - | B3-2 | 10 SOUTH CHICAGO | Unverified | - |
| 26-05-100-042-0000 | 8750 S BUFFALO AVE | Owned by City - | RS-2 | 10 SOUTH CHICAGO | Unverified | - |
| 26-05-102-006-0000 | 8815 S BURLEY AVE | Owned by City - | RT-4 | 10 SOUTH CHICAGO | Unverified | - |
| 26-05-108-036-0000 | 3240 E 91ST ST | Owned by City - | RS-2 | 10 SOUTH CHICAGO | Unverified | = = |
| 26-30-305-018-0000 | 12620 S EXCHANGE AVE | Owned by City - | RS-2 | 10 SOUTH DEERING | Unverified | - |
| 21-32-209-027-0000 | 8508 S BUFFALO AVE | Owned by City - | RT-4 | 10 SOUTH CHICAGO | Unverified | _ |
| 26-05-105-039-0000 | 8938 S MACKINAW AVE | Owned by City - | RS-2 | 10 SOUTH CHICAGO | Unverified | |
| 20-09-106-004-0000 | 4807 S UNION AVE | Owned by City - | RS-3 | 11 NEW CITY | Verified | 2/28/1978 - |
| 17-29-407-006-0000 | 2538 S ARCHER AVE | Owned by City - | PMD 11 | 11 BRIDGEPORT | Unverified | 2/20/13/0 |
| 17-28-328-043-0000 | 3048 S LOWE AVE | Owned by City - | POS-2 | 11 BRIDGEPORT | Unverified | |
| | | | | | | |
| 20-05-101-028-0000 | 1439 W PERSHING RD | Owned by City - | PMD 8 | 11 NEW CITY | Unverified | - |
| 17-33-118-006-0000 | 3415 S HALSTED ST | Owned by City - | B1-2 | 11 BRIDGEPORT | Unverified | - |
| 20-09-100-044-0000 | 4701 S HALSTED ST | Owned by City - | B3-1 | 11 NEW CITY | Unverified | - |
| 20-09-103-036-0000 | 728 W 48TH ST | Owned by City - | RS-3 | 11 NEW CITY | Unverified | - |
| 17-29-407-007-0000 | 2534 S ARCHER AVE | Owned by City - | PMD 11 | 11 BRIDGEPORT | Unverified | - |
| 17-29-407-008-0000 | 2532 S ARCHER AVE | Owned by City - | PMD 11 | 11 BRIDGEPORT | Unverified | - |
| 17-34-404-088-0000 | 536 W 28TH ST | Owned by City - | RS-3 | 11 BRIDGEPORT | Unverified | |
| 17-32-404-026-0000 | 3518 S HALSTED ST | Owned by City Y | B3-3 | 11 BRIDGEPORT | Unverified | - |
| 17-29-407-011-0000 | 2520 S ARCHER AVE | Owned by City - | PMD 11 | 11 BRIDGEPORT | Verified | 12/11/1987 - |
| 17-21-314-026-0000 | 2012 S CANALPORT AVE | Owned by City - | RT-4 | 11 LOWER WEST SIDE | Unverified | |
| 17-29-407-015-0000 | 2500 S ARCHER AVE | Owned by City - | C1-2 | 11 BRIDGEPORT | Unverified | |
| 20-04-313-047-0000 | 4459 S UNION AVE | Owned by City - | RS-3 | 11 NEW CITY | Unverified | _ |
| 17-20-445-019-0000 | 2108 S HALSTED ST | Owned by City - | M1-2 | 11 LOWER WEST SIDE | Verified | 2/10/1987 - |
| 20-04-116-018-0000 | 442 W ROOT ST | Owned by City - | C1-5 | 11 NEW CITY | Unverified | - |
| 20-04-116-018-0000 | 4022 S EMERALD AVE | | | | | _ |
| | | Owned by City - | PMD 8 | 11 NEW CITY | Unverified | 2/47/2000 |
| 20-05-200-081-0000 | 4150 S HALSTED ST | Owned by City Y | M2-3 | 11 NEW CITY | Verified | 2/17/2000 - |
| 17-33-100-017-0000 | 3153 S HALSTED ST | Owned by City - | B1-2 | 11 BRIDGEPORT | Unverified | - |
| 17-33-100-014-0000 | 3147 S HALSTED ST | Owned by City - | B1-2 | 11 BRIDGEPORT | Unverified | |
| 20-04-322-014-0000 | 531 W 45TH ST | Owned by City - | RS-3 | 11 NEW CITY | Unverified | |
| 17-29-304-001-0000 | 1449 W FULLER ST | Owned by City - | POS-2 | 11 BRIDGEPORT | Unverified | |
| 17-32-223-040-0000 | 3410 S HALSTED ST | Owned by City - | B1-2 | 11 BRIDGEPORT | Unverified | |
| 17-29-407-012-0000 | 2516 S ARCHER AVE | Owned by City - | C1-2 | 11 BRIDGEPORT | Unverified | |
| 20-04-100-014-0000 | 3901 S HALSTED ST | Owned by City - | M2-3 | 11 NEW CITY | Unverified | |
| 17-33-304-002-0000 | 3535 S WALLACE ST | Owned by City - | RS-3 | 11 BRIDGEPORT | Partially Verified | _ |
| 17-33-304-004-0000 | 3539 S WALLACE ST | Owned by City - | RS-3 | 11 BRIDGEPORT | Partially Verified | - |
| 17-33-304-004-0000 | 3239 S MORGAN ST | Owned by City - | RS-3 | 11 BRIDGEPORT | Unverified | _ |
| | | | | | | _ |
| 20-04-320-001-0000 | 4501 S UNION AVE | Owned by City - | RS-3 | 11 NEW CITY | Unverified | |
| 20-09-103-010-0000 | 745 W 47TH PL | Owned by City - | RS-3 | 11 NEW CITY | Unverified | - |
| 20-04-122-007-0000 | 441 W ROOT ST | Owned by City - | RS-3 | 11 FULLER PARK | Partially Verified | |
| 17-29-407-014-0000 | 2506 S ARCHER AVE | Owned by City - | C1-2 | 11 BRIDGEPORT | Unverified | |
| 17-32-404-019-0000 | 3520 S HALSTED ST | Owned by City - | B3-3 | 11 BRIDGEPORT | Unverified | |
| 17-28-231-073-0000 | 2524 S WENTWORTH AVE | Owned by City - | PD 81 | 11 ARMOUR SQUARE | Unverified | |
| 20-05-102-025-0000 | 4059 S PACKERS AVE | Owned by City - | PMD 8 | 11 NEW CITY | Unverified | |
| 20-05-104-006-0000 | 1530 W 41ST ST | Owned by City - | PMD 8 | 11 NEW CITY | Verified | 10/4/2017 - |
| 17-29-407-013-0000 | 2512 S ARCHER AVE | Owned by City - | C1-2 | 11 BRIDGEPORT | Unverified | , -,, |
| 20-09-103-037-0000 | 724 W 48TH ST | Owned by City - | RS-3 | 11 NEW CITY | Unverified | - |
| | 3856 S UNION AVE | | M1-2 | | | _ |
| 17-33-322-044-0000 | | | | 11 BRIDGEPORT | Partially Verified | - |
| 17-33-118-013-0000 | 3435 S HALSTED ST | Owned by City - | B1-3 | 11 BRIDGEPORT | Unverified | |
| 17-29-418-033-0000 | 2622 S GREEN ST | Owned by City - | RT-4 | 11 BRIDGEPORT | Partially Verified | - |
| | | | | | | |

| 17-32-208-006-0000 | 3102 S HALSTED ST | Owned by City - | B3-2 | 11 BRIDGEPORT | Unverified | - |
|----------------------------------------------------------------------------------------------------------------------------------------------------------------------------------------------------------------------------------------------------------------------------------------------------------------------------------------------------------------------------------------------------------------------------------------------------------------------------------------------------------------------------------------------------------------------------------------------------------------------------------------------------------------------------------------------------------------------------------------------------------------------------------------------------------------------------------------------------------------------------------------------------------------------------------------------------------------------------------------------------------------------------------------------------------------------------------------------------------------------------------------------------------------------------------------------------------------------------------------------------------------------------------------------------------------------------------------------------------------------------------------------------------------------------------------------------------------------------------------------------------------------------------------------------------------------------------------------------------------------------------------------------------------------------------------------------------------------------------------------------------------------------------------------------------------------------|--------------------------------------------------------------------------------------------------------------------------------------------------------------------------------------------------------------------------------------------------------------------------------------------------------------------------------------------------------------------------------------------------------------------------------------------------------------------------------------------------------------------------------------------------------------------------------------------------------------------------------------------------------------------------------------------------------------------------------------------------------------------------------------------------------------------------------------------------------------------------------------------------------------------------------------------------------------------------------------------------------------------------------------------------------------------------------------------------------------------------------------------------------------------------------------------------------------------------------------------------------------------------------------------------------------------------------------------------------------------------------------------------------------------------------------------------------------------------------------------------------------------------------------------------------------------------------------------------------------------------------------------------------------------------------------------------------------------------------------------------------------------------------------------------------------------------------------------------------------------------------------------------------------------------------------------------------------------------------------------------------------------------------------------------------------------------------------------------------------------------------|--------------------------------------------------------------------------------------------------------------------------------------------------------------------------------------------------------------------------------------------------------------------------------------------------------------------------------------------------------------------------------------------------------------------------------------------------------------------------------------------------------------------------------------------------------------------------------------------------------------------------------------------------------------------------------------------------------------------------------------------------------------------------------------------------------------------------------------------------------------------------------------------------------------------------------------------------------------------------------------------------------------------------------------------------------------------------------------------------------------------------------------------------------------------------------------------------------------------------------------------------------------------------------------------------------------------------------------------------------------------------------------------------------------------------------------------------------------------------------------------------------------------------------------------------------------------------------------------------------------------------------------------------------------------------------------------------------------------------------------------------------------------------------------------------------------------------------------------------------------------------------------------------------------------------------------------------------------------------------------------------------------------------------------------------------------------------------------------------------------------------------|-------------------------------------------------------------------------------------|--------------------------------------------------------------------------------------------------------------------------------------------------------------------------------------------------------------------------------------------------------------------------------------------------------------------------------------------------------------------------------------------------------------------------------------------------------------------------------------------------------------------------------------------------------------------------------------------------------------------------------------------------------------------------------------------------------------------------------------------------------------------------------------------------------------------------------------------------------------------------------------------------------------------------------------------------------------------------------------------------------------------------------------------------------------------------------------------------------------------------------------------------------------------------------------------------------------------------------------------------------------------------------------------------------------------------------------------------------------------------------------------------------------------------------------------------------------------------------------------------------------------------------------------------------------------------------------------------------------------------------------------------------------------------------------------------------------------------------------------------------------------------------------------------------------------------------------------------------------------------------------------------------------------------------------------------------------------------------------------------------------------------------------------------------------------------------------------------------------------------------|--------------------------------------------------------------------------------------------------------------------------------------------------------------------------------------------------------------------------------------------------------------------------------------------------------------------------------------------------------------------------------------------------------------------------------------------------------------------------------------------------------------------------------------------------------------------------------------------------------------------------------------------------------------------------------------------------------------------------------------------------------------------------------------------------------------------------------------------------------------------------------------------------------------|--------------------------------------------------------------------------------------------------------------------------------------------------------------------------------------------------------------------------------------------------------------------------------------------------------------------------------------------------------------------------------------------------------------------------------------------------------------------------------------------------------------------------------------------------------------------------------------------------------------------------------------------------------------------------------------------------------------------------------------------------------------------------------------------------------------------------------------------------------------------------------------------------------------------------------------------------------------------------------------------------------------------------------------------------------------------------------------------------------------------------------------------------------------------------------------------------------------------------------------------------------------------------------------------------------------------------------------------------------------------------------------------------------------------------------------------------------------------------------------------------------------------------------------------------------------------------------------------------------------------------------------------------------------------------------------------------------------------------------------------------------------------------------------------------------------------------------------------------------------------------------------------------------------------------------------------------------------------------------------------------------------------------------------------------------------------------------------------------------------------------------|
| 20-04-106-006-0000 | 4023 S HALSTED ST | Owned by City - | PMD 8 | 11 NEW CITY | Partially Verified | - |
| 20-09-103-035-0000 | 730 W 48TH ST | Owned by City - | RS-3 | 11 NEW CITY | Partially Verified | - |
| 20-04-115-031-0000 | 534 W ROOT ST | Owned by City - | RT-4 | 11 NEW CITY | Partially Verified | - |
| 20-05-200-105-0000 | 4512 S HALSTED ST | Owned by City - | PMD 8 | 11 NEW CITY | Partially Verified | - |
| 20-04-120-004-0000 | 615 W ROOT ST | Owned by City - | C1-5 | 11 NEW CITY | Partially Verified | - |
| 20-04-319-001-0000 | 4503 S HALSTED ST | Owned by City - | B3-2 | 11 NEW CITY | Partially Verified | - |
| 17-32-208-005-0000 | 3100 S HALSTED ST | Owned by City - | B3-2 | 11 BRIDGEPORT | Unverified | - |
| 20-09-105-003-0000 | 745 W 48TH ST | Owned by City - | RS-3 | 11 NEW CITY | Unverified | - |
| 17-32-208-007-0000 | 3106 S HALSTED ST | Owned by City - | B3-2 | 11 BRIDGEPORT | Unverified | - |
| 20-09-106-017-0000 | 633 W 48TH ST | Owned by City - | RS-3 | 11 NEW CITY | Partially Verified | - |
| 17-28-125-029-0000 | 3019 S LOWE AVE | Owned by City - | RS-3 | 11 BRIDGEPORT | Partially Verified | = = |
| 20-04-106-007-0000 | 4010 S EMERALD AVE | Owned by City - | PMD 8 | 11 NEW CITY | Partially Verified | = = |
| 20-05-200-114-0000 | 4512 S HALSTED ST | Owned by City - | PMD 8 | 11 NEW CITY | Partially Verified | - |
| 20-05-200-156-0000 | 4600 S HALSTED ST | Owned by City - | PMD 8 | 11 NEW CITY | Partially Verified | - |
| 17-33-322-043-0000 | 3854 S UNION AVE | Owned by City - | M1-2 | 11 BRIDGEPORT | Partially Verified | - |
| 20-09-103-044-0000 | 4748 S UNION AVE | Owned by City - | RS-3 | 11 NEW CITY | Partially Verified | - |
| 20-04-106-005-0000 | 4025 S HALSTED ST | Owned by City - | PMD 8 | 11 NEW CITY | Partially Verified | - |
| 20-09-101-049-0000 | 642 W 47TH PL | Owned by City - | RS-3 | 11 NEW CITY | Unverified | - |
| 20-05-200-095-0000 | 4512 S HALSTED ST | Owned by City - | PMD 8 | 11 NEW CITY | Partially Verified | - |
| 17-28-125-030-0000 | 3021 S LOWE AVE | Owned by City - | RS-3 | 11 BRIDGEPORT | Partially Verified | - |
| 20-04-319-002-0000 | 4506 S HALSTED ST | Owned by City - | PMD 8 | 11 NEW CITY | Partially Verified | - |
| 20-09-105-011-0000 | 725 W 48TH ST | Owned by City - | RS-3 | 11 NEW CITY | Partially Verified | - |
| 16-25-219-016-0000 | 2617 W LUTHER ST | Owned by City - | RT-4 | 12 SOUTH LAWNDALE | Unverified | - |
| 16-25-109-045-0000 | 2358 S WHIPPLE ST | Owned by City Y | RT-4 | 12 SOUTH LAWNDALE | Verified | 12/20/1905 - |
| 16-26-207-036-0000 | 2238 S KEDZIE AVE | Owned by City - | B3-2 | 12 SOUTH LAWNDALE | Partially Verified | - |
| 17-31-213-017-0000 | 3160 S ROBINSON ST | Owned by City - | POS-2 | 12 MCKINLEY PARK | Unverified | - |
| 17-31-216-019-0000 | 3400 S ARCHER AVE | Owned by City - | C2-2 | 12 MCKINLEY PARK | Unverified | - |
| 20-06-400-008-0000 | 1928 W 46TH ST | Owned by City - | C3-2 | 12 NEW CITY | Verified | 1/10/2008 - |
| 16-23-221-014-0000 | 2433 S CHRISTIANA AVE | Owned by City - | RT-4 | 12 SOUTH LAWNDALE | Partially Verified | - |
| 16-25-100-010-0000 | 2221 S KEDZIE AVE | Owned by City - | B3-2 | 12 SOUTH LAWNDALE | Partially Verified | - |
| 16-36-417-036-0000 | 2716 W 38TH ST | Owned by City - | RS-3 | 12 BRIGHTON PARK | Unverified | - |
| 20-06-100-122-0000 | 2001 W PERSHING RD | Owned by City Y | M2-3 | 12 NEW CITY | Verified | 12/15/1998 - |
| 16-24-413-017-0000 | 1920 S FAIRFIELD AVE | Owned by City - | RS-3 | 12 SOUTH LAWNDALE | Unverified | - |
| 16-25-128-013-0000 | 2831 W 25TH PL | Owned by City - | RT-4 | 12 SOUTH LAWNDALE | Verified | 3/15/1995 - |
| 16-25-219-014-0000 | 2623 W LUTHER ST | Owned by City - | RT-4 | 12 SOUTH LAWNDALE | Unverified | = = |
| 16-26-228-004-0000 | 2509 S HOMAN AVE | Owned by City - | RT-4 | 12 SOUTH LAWNDALE | Unverified | |
| 16-24-422-037-0000 | 2720 W CERMAK RD | Owned by City Y | B3-2 | 12 SOUTH LAWNDALE | Unverified | |
| 16-25-219-015-0000 | 2621 W LUTHER ST | Owned by City - | RT-4 | 12 SOUTH LAWNDALE | Unverified | |
| 17-31-213-016-0000 | 3158 S ROBINSON ST | Owned by City - | POS-2 | 12 MCKINLEY PARK | Unverified | - |
| 17-31-213-018-0000 | 3162 S ROBINSON ST | Owned by City - | POS-2 | 12 MCKINLEY PARK | Unverified | - |
| 16-25-106-032-0000 | 2866 W 23RD ST | Owned by City - | RT-4 | 12 SOUTH LAWNDALE | Unverified | - |
| 16-25-213-037-0000 | 2622 W 24TH PL | Owned by City - | RT-4 | 12 SOUTH LAWNDALE | Unverified | - |
| 16-25-219-020-0000 | 2609 W LUTHER ST | Owned by City - | RT-4 | 12 SOUTH LAWNDALE | Unverified | - |
| 16-25-219-029-0000 | 2640 W 25TH ST | Owned by City - | RT-4 | 12 SOUTH LAWNDALE | Unverified | - |
| 16-25-218-028-0000 | 2658 W LUTHER ST | Owned by City - | RT-4 | 12 SOUTH LAWNDALE | Unverified | - |
| 16-25-218-045-0000 | 2616 W LUTHER ST | Owned by City - | RT-4 | 12 SOUTH LAWNDALE | Unverified | - |
| 16-36-204-002-0000 | 2445 W 34TH PL | Owned by City - | RS-3 | 12 MCKINLEY PARK | Unverified | - |
| 16-36-315-024-0000 | 2900 W 38TH ST | Owned by City - | M1-2 | 12 BRIGHTON PARK | Verified | 1/25/1999 - |
| 17-31-229-041-0000 | | | | | | |
| 17-31-225-041-0000 | 1644 W 35TH ST | Owned by City - | RS-3 | 12 MCKINLEY PARK | Verified | 3/2/1995 - |
| 17-31-213-014-0000 | 3154 S ROBINSON ST | Owned by City - Owned by City - | RS-3 POS-2 | | Verified Unverified | 3/2/1995 - |
| | | | | 12 MCKINLEY PARK | | 3/2/1995 - |
| 17-31-213-014-0000 | 3154 S ROBINSON ST | Owned by City - | POS-2 | 12 MCKINLEY PARK 12 MCKINLEY PARK | Unverified | 3/2/1995 - |
| 17-31-213-014-0000 16-36-203-017-0000 | 3154 S ROBINSON ST 2438 W 34TH PL | Owned by City - Owned by City - | POS-2 RS-3 | 12 MCKINLEY PARK 12 MCKINLEY PARK 12 MCKINLEY PARK | Unverified Partially Verified | 3/2/1995 - - - - - 1/15/2009 - |
| 17-31-213-014-0000 16-36-203-017-0000 16-24-315-014-0000 | 3154 S ROBINSON ST 2438 W 34TH PL 2860 W CERMAK RD | Owned by City - Owned by City - Owned by City - | POS-2 RS-3 B3-2 | 12 MCKINLEY PARK 12 MCKINLEY PARK 12 MCKINLEY PARK 12 SOUTH LAWNDALE | Unverified Partially Verified Unverified | |
| 17-31-213-014-0000 16-36-203-017-0000 16-24-315-014-0000 19-22-108-012-0000 | 3154 S ROBINSON ST 2438 W 34TH PL 2860 W CERMAK RD 6429 S CICERO AVE | Owned by City - Owned by City - Owned by City - Owned by City - | POS-2 RS-3 B3-2 B1-1 | 12 MCKINLEY PARK 12 MCKINLEY PARK 12 MCKINLEY PARK 12 SOUTH LAWNDALE 13 CLEARING | Unverified Partially Verified Unverified Verified | - - - - 1/15/2009 - |
| 17-31-213-014-0000 16-36-203-017-0000 16-24-315-014-0000 19-22-108-012-0000 19-22-108-043-0000 | 3154 S ROBINSON ST 2438 W 34TH PL 2860 W CERMAK RD 6429 S CICERO AVE 6411 S CICERO AVE | Owned by City - | POS-2 RS-3 B3-2 B1-1 B1-1 | 12 MCKINLEY PARK 12 MCKINLEY PARK 12 MCKINLEY PARK 12 SOUTH LAWNDALE 13 CLEARING 13 CLEARING | Unverified Partially Verified Unverified Verified Verified | |
| 17-31-213-014-0000 16-36-203-017-0000 16-24-315-014-0000 19-22-108-012-0000 19-22-108-043-0000 19-22-108-008-0000 | 3154 S ROBINSON ST 2438 W 34TH PL 2860 W CERMAK RD 6429 S CICERO AVE 6411 S CICERO AVE 6419 S CICERO AVE | Owned by City - | POS-2 RS-3 B3-2 B1-1 B1-1 B1-1 | 12 MCKINLEY PARK 12 MCKINLEY PARK 12 MCKINLEY PARK 12 SOUTH LAWNDALE 13 CLEARING 13 CLEARING 13 CLEARING | Unverified Partially Verified Unverified Verified Verified Verified Verified | 1/15/2009 - 1/15/2009 - 1/15/2009 - |
| 17-31-213-014-0000 16-36-203-017-0000 16-24-315-014-0000 19-22-108-012-0000 19-22-108-043-0000 19-22-108-008-0000 19-22-108-007-0000 | 3154 S ROBINSON ST 2438 W 34TH PL 2860 W CERMAK RD 6429 S CICERO AVE 6411 S CICERO AVE 6419 S CICERO AVE 6417 S CICERO AVE | Owned by City - | POS-2 RS-3 B3-2 B1-1 B1-1 B1-1 B1-1 | 12 MCKINLEY PARK 12 MCKINLEY PARK 12 MCKINLEY PARK 12 SOUTH LAWNDALE 13 CLEARING 13 CLEARING 13 CLEARING 13 CLEARING | Unverified Partially Verified Unverified Verified Verified Verified Verified | - 1/15/2009 - 1/15/2009 - 1/15/2009 - 1/15/2009 - 1/15/2009 - 1/15/2009 - 1/15/2009 - 1/15/2009 - 1/15/2009 - 1/15/2009 - 1/15/2009 - 1/15/2009 - 1/15/2009 - 1/15/2009 - 1/15/2009 - 1/15/2009 - 1/15/2009 - 1/15/2009 - 1/15/2009 - 1/15/2009 - 1/15/2009 - 1/15/2009 - 1/15/2009 - 1/15/2009 - 1/15/2009 - 1/15/2009 - 1/15/2009 - 1/15/2009 - 1/15/2009 - 1/15/2009 - 1/15/2009 - 1/15/2009 - 1/15/2009 - 1/15/2009 - 1/15/2009 - 1/15/2009 - 1/15/2009 - 1/15/2009 - 1/15/2009 - 1/15/2009 - 1/15/2009 - 1/15/2009 - 1/15/2009 - 1/15/2009 - 1/15/2009 - 1/15/2009 - 1/15/2009 - 1/15/2009 - 1/15/2009 - 1/15/2009 - 1/15/2009 - 1/15/2009 - 1/15/2009 - 1/15/2009 - 1/15/2009 - 1/15/2009 - 1/15/2009 - 1/15/2009 - 1/15/2009 - 1/15/2009 - 1/15/2009 - 1/15/2009 - 1/15/2009 - 1/15/2009 - 1/15/2009 - 1/15/2009 - 1/15/2009 - 1/15/2009 - 1/15/2009 - 1/15/2009 - 1/15/2009 - 1/15/2009 - 1/15/2009 - 1/15/2009 - 1/15/2009 - 1/15/2009 - 1/15/2009 - 1/15/2009 - 1/15/2009 - 1/15/2009 - 1/15/2009 - 1/15/2009 - 1/15/2009 - 1/15/2009 - 1/15/2009 - 1/15/2009 - 1/15/2009 - 1/15/2009 - 1/15/2009 - 1/15/2009 - 1/15/2009 - 1/15/2009 - 1/15/2009 - 1/15/2009 - 1/15/2009 - 1/15/2009 - 1/15/2009 - 1/15/2009 - 1/15/2009 - 1/15/2009 - 1/15/2009 - 1/15/2009 - 1/15/2009 - 1/15/2009 - 1/15/2009 - 1/15/2009 - 1/15/2009 - 1/15/2009 - 1/15/2009 - 1/15/2009 - 1/15/2009 - 1/15/2009 - 1/15/2009 - 1/15/2009 - 1/15/2009 - 1/15/2009 - 1/15/2009 - 1/15/2009 - 1/15/2009 - 1/15/2009 - 1/15/2009 - 1/15/2009 - 1/15/2009 - 1/15/2009 - 1/15/2009 - 1/15/2009 - 1/15/2009 - 1/15/2009 - 1/15/2009 - 1/15/2009 - 1/15/2009 - 1/15/2009 - 1/15/2009 - 1/15/2009 - 1/15/2009 - 1/15/2009 - 1/15/2009 - 1/15/2009 - 1/15/2009 - 1/15/2009 - 1/15/2009 - 1/15/2009 - 1/15/2009 - 1/15/2009 - 1/15/2009 - 1/15/2009 - 1/15/2009 - 1/15/2009 - 1/15/2009 - 1/15/2009 - 1/15/2009 - 1/15/2009 - 1/15/2009 - 1/15/2009 - 1/15/2009 - 1/15/2009 - 1/15/2009 - 1/15/2009 - 1/15/2009 - 1/15/2009 - 1/15/2009 - 1/15/2009 - 1/15/2000 - 1/15/2000 - 1/15/2000 - 1/15/2000 - 1/15/2000 - 1/15/2000 - 1/15/2000 - 1/15/2000 - 1/15 |
| 17-31-213-014-0000 16-36-203-017-0000 16-24-315-014-0000 19-22-108-012-0000 19-22-108-043-0000 19-22-108-007-0000 19-21-109-005-0000 | 3154 S ROBINSON ST 2438 W 34TH PL 2860 W CERMAK RD 6429 S CICERO AVE 6411 S CICERO AVE 6419 S CICERO AVE 6419 S CICERO AVE 6417 S CICERO AVE 6411 S CENTRAL AVE | Owned by City - Owned by City Y | POS-2 RS-3 B3-2 B1-1 B1-1 B1-1 B1-1 B1-1 | 12 MCKINLEY PARK 12 MCKINLEY PARK 12 MCKINLEY PARK 12 SOUTH LAWNDALE 13 CLEARING 13 CLEARING 13 CLEARING 13 CLEARING 13 CLEARING 13 CLEARING | Unverified Partially Verified Unverified Verified Verified Verified Verified Verified Partially Verified | 1/15/2009 - 1/15/2009 - 1/15/2009 - 1/15/2009 - 1/15/2009 - 1/2/31/1929 - |
| 17-31-213-014-0000 16-36-203-017-0000 16-24-315-014-0000 19-22-108-012-0000 19-22-108-004-0000 19-22-108-005-0000 19-22-108-007-0000 19-21-109-005-0000 19-22-108-010-0000 | 3154 S ROBINSON ST 2438 W 34TH PL 2860 W CERMAK RD 6429 S CICERO AVE 6411 S CICERO AVE 6411 S CICERO AVE 6417 S CICERO AVE 6417 S CICERO AVE 6417 S CICERO AVE 6418 C SCENTRAL AVE 6425 S CICERO AVE | Owned by City | POS-2 RS-3 B3-2 B1-1 B1-1 B1-1 B1-1 B1-1 | 12 MCKINLEY PARK 12 MCKINLEY PARK 12 MCKINLEY PARK 12 SOUTH LAWNDALE 13 CLEARING | Unverified Partially Verified Unverified Verified Verified Verified Verified Partially Verified Verified | 1/15/2009 - 1/15/2009 - 1/15/2009 - 1/15/2009 - 1/2/31/1929 - 1/15/2009 - |
| 17-31-213-014-0000 16-36-203-017-0000 16-24-315-014-0000 19-22-108-012-0000 19-22-108-043-0000 19-22-108-008-0000 19-22-108-007-0000 19-21-109-005-0000 19-22-108-013-0000 19-22-108-013-0000 | 3154 S ROBINSON ST 2438 W 34TH PL 2850 W CERMAK RD 6429 S CICERO AVE 6411 S CICERO AVE 6419 S CICERO AVE 6417 S CICERO AVE 6411 S CENTRAL AVE 6425 S CICERO AVE 6433 S CICERO AVE | Owned by City | POS-2 RS-3 B3-2 B1-1 B1-1 B1-1 B1-1 B1-1 B1-1 B1-1 | 12 MCKINLEY PARK 12 MCKINLEY PARK 12 MCKINLEY PARK 12 SOUTH LAWNDALE 13 CLEARING | Unverified Partially Verified Unverified Verified Verified Verified Verified Partially Verified Verified Verified | 1/15/2009 - 1/15/2009 - 1/15/2009 - 1/15/2009 - 1/2/31/1929 - 1/15/2009 - |
| 17-31-213-014-0000 16-36-203-017-0000 16-36-203-017-0000 19-22-108-012-0000 19-22-108-043-0000 19-22-108-008-0000 19-22-108-007-0000 19-21-109-005-0000 19-22-108-010-0000 19-22-108-013-0000 19-22-108-013-0000 19-20-203-041-0000 | 3154 S ROBINSON ST 2438 W 34TH PL 2860 W CERMAK RD 6429 S CICERO AVE 6411 S CICERO AVE 6419 S CICERO AVE 6419 S CICERO AVE 6417 S CICERO AVE 6411 S CENTRAL AVE 6425 S CICERO AVE 6435 S CICERO AVE 6438 S CICERO AVE 56316 W 63RD PL | Owned by City | POS-2 RS-3 B3-2 B1-1 B1-1 B1-1 B1-1 B1-1 B1-1 B1-1 B1 | 12 MCKINLEY PARK 12 MCKINLEY PARK 12 MCKINLEY PARK 12 SOUTH LAWNDALE 13 CLEARING | Unverified Partially Verified Unverified Verified Verified Verified Verified Partially Verified Verified Uverified Uverified Uverified Unverified Unverified | 1/15/2009 - 1/15/2009 - 1/15/2009 - 1/15/2009 - 1/15/2009 - 1/15/2009 - 1/15/2009 - |
| 17-31-213-014-0000 16-36-203-017-0000 16-24-315-014-0000 19-22-108-012-0000 19-22-108-008-0000 19-22-108-009-0000 19-22-108-009-0000 19-22-108-010-0000 19-22-108-010-0000 19-22-108-010-0000 19-22-108-010-0000 19-22-108-010-0000 19-22-108-011-0000 | 3154 S ROBINSON ST 2438 W 34TH PL 2860 W CERMAK RD 6429 S CICERO AVE 6411 S CICERO AVE 6411 S CICERO AVE 6417 S CICERO AVE 6417 S CICERO AVE 6417 S CICERO AVE 6418 S CICERO AVE 6418 S CICERO AVE 6438 S CICERO AVE 6438 S CICERO AVE 6438 C ICERO AVE 6438 C ICERO AVE 6438 C ICERO AVE 6437 S CICERO AVE | Owned by City | POS-2 RS-3 B3-2 B1-1 B1-1 B1-1 B1-1 B1-1 B1-1 B1-1 B1 | 12 MCKINLEY PARK 12 MCKINLEY PARK 12 MCKINLEY PARK 12 SOUTH LAWNDALE 13 CLEARING | Unverified Partially Verified Unverified Verified Verified Verified Partially Verified Partially Verified Verified Verified Verified Verified Verified Verified Verified Verified | 1/15/2009 - 1/15/2009 - 1/15/2009 - 1/15/2009 - 1/2/31/1929 - 1/15/2009 - 1/15/2009 - |
| 17-31-213-014-0000 16-36-203-017-0000 16-24-315-014-0000 19-22-108-012-0000 19-22-108-043-0000 19-22-108-008-0000 19-22-108-007-0000 19-21-109-005-0000 19-22-108-013-0000 19-22-108-013-0000 19-22-108-013-0000 19-22-203-041-0000 19-22-203-013-0000 19-20-203-030-0000 | 3154 S ROBINSON ST 2438 W 34TH PL 2486 W CERMAK RD 6429 S CICERO AVE 6411 S CICERO AVE 6411 S CICERO AVE 6417 S CICERO AVE 6417 S CICERO AVE 6411 S CENTRAL AVE 6425 S CICERO AVE 6433 S CICERO AVE 6433 S CICERO AVE 5616 W 63RD PL 6427 S CICERO AVE 5624 W 63RD PL | Owned by City | POS-2 RS-3 B3-2 B1-1 B1-1 B1-1 B1-1 B1-1 B1-1 B1-1 B1 | 12 MCKINLEY PARK 12 MCKINLEY PARK 12 MCKINLEY PARK 12 SOUTH LAWNDALE 13 CLEARING | Unverified Partially Verified Unverified Verified Verified Verified Verified Verified Verified Verified Verified Unverified Unverified Unverified Unverified Unverified Unverified Unverified Unverified Unverified | 1/15/2009 - 1/15/2009 - 1/15/2009 - 1/15/2009 - 1/15/2009 - 1/15/2009 - 1/15/2009 - |
| 17-31-213-014-0000 16-36-203-017-0000 16-24-315-014-0000 19-22-108-012-0000 19-22-108-008-0000 19-22-108-009-0000 19-21-109-005-0000 19-21-109-005-0000 19-22-108-011-0000 19-22-108-011-0000 19-22-108-011-0000 19-22-108-011-0000 19-22-108-011-0000 19-22-108-011-0000 19-22-108-010000 19-22-108-010000 | 3154 S ROBINSON ST 2438 W 34TH PL 2850 W CERMAK RD 6429 S CICERO AVE 6411 S CICERO AVE 6411 S CICERO AVE 6417 S CICERO AVE 6411 S CICERO AVE 6417 S CICERO AVE 6415 S CICERO AVE 6425 S CICERO AVE 6433 S CICERO AVE 6436 W 63RD PL 6427 S CICERO AVE 5624 W 63RD PL 6423 S CICERO AVE | Owned by City | POS-2 RS-3 B3-2 B1-1 B1-1 B1-1 B1-1 B1-1 B1-1 B1-1 B1 | 12 MCKINLEY PARK 12 MCKINLEY PARK 12 MCKINLEY PARK 12 SOUTH LAWNDALE 13 CLEARING | Unverified Partially Verified Unverified Verified Verified Verified Verified Partially Verified Verified Verified Unverified Unverified Unverified Unverified Verified Verified | 1/15/2009 - 1/15/2009 - 1/15/2009 - 1/15/2009 - 1/15/2009 - 1/15/2009 - 1/15/2009 - |
| 17-31-213-014-0000 16-36-203-017-0000 16-24-315-014-0000 19-22-108-013-0000 19-22-108-008-0000 19-22-108-009-0000 19-22-108-009-0000 19-22-108-019-0000 19-22-108-019-0000 19-22-108-019-0000 19-22-108-019-0000 19-22-108-019-0000 19-22-108-019-0000 19-22-108-019-0000 19-21-108-009-0000 | 3154 S ROBINSON ST 2438 W 34TH PL 24580 W CERMAK RD 6429 S CICERO AVE 6411 S CICERO AVE 6411 S CICERO AVE 6419 S CICERO AVE 6417 S CICERO AVE 6417 S CICERO AVE 6411 S CICERO AVE 6418 S CICERO AVE 6431 S CICERO AVE 6433 S CICERO AVE 6438 C CICERO AVE 5616 W 63RD PL 6427 S CICERO AVE 5624 W 63RD PL 6427 S CICERO AVE 5621 S CICERO AVE | Owned by City | POS-2 RS-3 B3-2 B1-1 B1-1 B1-1 B1-1 B1-1 B1-1 B1-1 B1 | 12 MCKINLEY PARK 12 MCKINLEY PARK 12 MCKINLEY PARK 12 SOUTH LAWNDALE 13 CLEARING | Unverified Partially Verified Unverified Verified Verified Verified Verified Verified Verified Verified Verified Unverified Unverified Unverified Unverified Unverified Unverified Unverified Unverified Unverified | 1/15/2009 - 1/15/2009 - 1/15/2009 - 1/15/2009 - 1/15/2009 - 1/15/2009 - 1/15/2009 - |
| 17-31-213-014-0000 16-36-203-017-0000 16-24-315-014-0000 19-22-108-012-0000 19-22-108-043-0000 19-22-108-008-0000 19-22-108-007-0000 19-21-109-005-0000 19-22-108-010-0000 19-22-108-013-0000 19-22-108-013-0000 19-22-108-013-0000 19-22-108-013-0000 19-22-108-013-0000 19-22-108-013-0000 19-21-109-00000 19-17-100-026-0000 | 3154 S ROBINSON ST 2438 W 34TH PL 2486 W CERMAK RD 6429 S CICERO AVE 6411 S CICERO AVE 6411 S CICERO AVE 6419 S CICERO AVE 6417 S CICERO AVE 6413 S CICERO AVE 6413 S CICERO AVE 6433 S CICERO AVE 6433 S CICERO AVE 6423 S CICERO AVE 5616 W 63RD PL 6427 S CICERO AVE 5624 W 63RD PL 6423 S CICERO AVE 5631 S CICERO AVE 5533 S NARRAGANSETT AVE | Owned by City | POS-2 RS-3 B3-2 B1-1 B1-1 B1-1 B1-1 B1-1 B1-1 B1-1 B1 | 12 MCKINLEY PARK 12 MCKINLEY PARK 12 MCKINLEY PARK 12 SOUTH LAWNDALE 13 CLEARING 13 CAPFIELD RIDGE 13 GARFIELD RIDGE | Unverified Partially Verified Unverified Verified Verified Verified Verified Verified Verified Verified Verified Verified Unverified Unverified Unverified Unverified Unverified Unverified Unverified Unverified | 1/15/2009 - 1/15/2009 - 1/15/2009 - 1/15/2009 - 1/15/2009 - 1/15/2009 - 1/15/2009 - |
| 17-31-213-014-0000 16-36-203-017-0000 16-24-315-014-0000 19-22-108-012-0000 19-22-108-043-0000 19-22-108-008-0000 19-22-108-008-0000 19-22-108-009-0000 19-22-108-010-0000 19-22-108-013-0000 19-22-108-013-0000 19-22-108-013-0000 19-22-108-013-0000 19-22-108-009-0000 19-17-100-026-0000 19-17-100-026-0000 19-17-308-041-0000 20-18-207-002-0000 | 3154 S ROBINSON ST 2438 W 34TH PL 2486 W CERMAK RD 6429 S CICERO AVE 6411 S CICERO AVE 6411 S CICERO AVE 6417 S CICERO AVE 6417 S CICERO AVE 6417 S CICERO AVE 6418 S CICERO AVE 6418 S CICERO AVE 6425 S CICERO AVE 6433 S CICERO AVE 5616 W 63RD PL 6427 S CICERO AVE 5624 W 63RD PL 6423 S CICERO AVE 5631 S CICERO AVE 5631 S CICERO AVE 5631 S MARRAGANSETT AVE 5630 W 63RD PL 6423 S CICERO AVE 5611 S CICERO AVE 5629 W 63TD PL | Owned by City | POS-2 RS-3 B3-2 B1-1 B1-1 B1-1 B1-1 B1-1 B1-1 B1-1 B1 | 12 MCKINLEY PARK 12 MCKINLEY PARK 12 MCKINLEY PARK 12 SOUTH LAWNDALE 13 CLEARING 13 GARFIELD RIDGE 13 GARFIELD RIDGE 13 CLEARING 13 CLEARING 13 CLEARING 13 CLEARING | Unverified Partially Verified Unverified Verified Verified Verified Verified Verified Verified Verified Verified Verified Unverified | 1/15/2009 - 1/15/2009 - 1/15/2009 - 1/15/2009 - 1/15/2009 - 1/2/31/1929 - 1/15/2009 - 1/15/2009 - 1/15/2009 - |
| 17-31-213-014-0000 16-36-203-017-0000 16-24-315-014-0000 19-22-108-013-0000 19-22-108-043-0000 19-22-108-008-0000 19-22-108-009-0000 19-22-108-010-0000 19-22-108-010-0000 19-22-108-011-0000 19-22-108-013-0000 19-22-108-013-0000 19-22-108-013-0000 19-22-108-013-0000 19-22-108-013-0000 19-15-109-044-0000 19-17-100-026-0000 19-17-308-041-0000 19-17-308-041-0000 19-17-308-041-0000 19-17-308-041-0000 19-17-308-041-0000 19-17-308-041-0000 19-17-100-020-0000 19-11-117-047-0000 | 3154 S ROBINSON ST 2438 W 34TH PL 2860 W CERMAK RD 6429 S CICERO AVE 6411 S CICERO AVE 6411 S CICERO AVE 6417 S CICERO AVE 6417 S CICERO AVE 6417 S CICERO AVE 6418 S CICERO AVE 6418 S CICERO AVE 6438 S CICERO AVE 6438 S CICERO AVE 6438 S CICERO AVE 5616 W 63RD PL 6427 S CICERO AVE 5624 W 63RD PL 6427 S CICERO AVE 5620 W 63RD PL 6428 S CICERO AVE 5601 W 63RD PL 6429 S CICERO AVE 5601 W 63RD PL 6429 S VICERO AVE 5612 W 63RD PL 6429 W 63RD PL 6429 S VICERO AVE 5520 W 63RD PL 6429 W 63RD PL | Owned by City | POS-2 RS-3 B3-2 B1-1 B1-1 B1-1 B1-1 B1-1 B1-1 B1-1 B1 | 12 MCKINLEY PARK 12 MCKINLEY PARK 12 MCKINLEY PARK 12 SOUTH LAWNDALE 13 CLEARING 13 WEST ELSDON 14 ARCHER HEIGHTS | Unverified Partially Verified Unverified Verified Verified Verified Verified Verified Verified Verified Verified Verified Unverified Verified | 1/15/2009 - 1/15/2009 - 1/15/2009 - 1/15/2009 - 1/15/2009 - 1/15/2009 - 1/15/2009 - |
| 17-31-213-014-0000 16-36-203-017-0000 16-24-315-014-0000 19-22-108-013-0000 19-22-108-043-0000 19-22-108-005-0000 19-22-108-005-0000 19-22-108-010-0000 19-22-108-010-0000 19-22-108-010-0000 19-22-108-011-0000 19-22-108-011-0000 19-22-108-011-0000 19-22-108-011-0000 19-22-108-011-0000 19-17-308-041-0000 19-17-308-041-0000 20-18-207-002-0000 19-11-117-047-0000 16-14-1106-001-0000 | 3154 S ROBINSON ST 2438 W 34TH PL 2458 W 34TH PL 2460 W CERMAK RD 6429 S CICERO AVE 6411 S CICERO AVE 6411 S CICERO AVE 6419 S CICERO AVE 6417 S CICERO AVE 6411 S CENTRAL AVE 6425 S CICERO AVE 6433 S CICERO AVE 6433 S CICERO AVE 6438 S CICERO AVE 5616 W 63RD PL 6427 S CICERO AVE 5624 W 63RD PL 6423 S CICERO AVE 5638 S CICERO AVE 5620 W 63RD PL 6122 W 63RD PL 6122 W 63RD PL 6122 W 63RD PL 6121 W 43TH ST 4259 W 55TH ST 3717 W 49TH ST 3953 S PULASKI RD | Owned by City | POS-2 RS-3 83-2 81-1 81-1 81-1 81-1 81-1 81-1 81-1 81 | 12 MCKINLEY PARK 12 MCKINLEY PARK 12 MCKINLEY PARK 12 SOUTH LAWNDALE 13 CLEARING 14 CLEARING 15 CLEARING 16 CLEARING 17 CLEARING 18 CLEARING 19 CLEARING 19 CLEARING 19 CLEARING 10 CLEARING 11 CLEARING 11 CLEARING 12 CLEARING 13 CLEARING 14 ARCHER HEIGHTS 14 ARCHER HEIGHTS | Unverified Partially Verified Unverified Verified Verified Verified Verified Verified Verified Verified Verified Unverified | 1/15/2009 - 1/15/2009 - 1/15/2009 - 1/15/2009 - 1/15/2009 - 1/2/31/1929 - 1/15/2009 - 1/15/2009 - 1/15/2009 - |
| 17-31-213-014-0000 16-36-203-017-0000 16-24-315-014-0000 19-22-108-012-0000 19-22-108-043-0000 19-22-108-008-0000 19-22-108-008-0000 19-22-108-009-0000 19-22-108-010-0000 19-22-108-013-0000 19-22-108-013-0000 19-22-108-013-0000 19-22-108-013-0000 19-22-108-009-0000 19-17-100-026-0000 19-17-100-026-0000 19-17-100-026-0000 19-11-117-047-0000 16-14-106-001-0000 19-11-210-053-0000 | 3154 S ROBINSON ST 2438 W 34TH PL 2486 W CERMAK RD 6429 S CICERO AVE 6411 S CICERO AVE 6411 S CICERO AVE 6419 S CICERO AVE 6417 S CICERO AVE 6417 S CICERO AVE 6413 S CICERO AVE 6413 S CICERO AVE 6425 S CICERO AVE 6425 S CICERO AVE 6426 S CICERO AVE 5616 W 63RD PL 6427 S CICERO AVE 5624 W 63RD PL 6427 S CICERO AVE 5615 CICERO AVE 5615 S CICERO AVE 5717 W 6718 S CICERO AVE 5718 S PRIASKI S CICERO S | Owned by City | POS-2 RS-3 B3-2 B1-1 B1-1 B1-1 B1-1 B1-1 B1-1 B1-1 B1 | 12 MCKINLEY PARK 12 MCKINLEY PARK 12 MCKINLEY PARK 12 SOUTH LAWNDALE 13 CLEARING 13 GARFIELD RIDGE 13 CLEARING 13 GARFIELD RIDGE 13 CLEARING 13 CLEARING 14 RACHER HEIGHTS 14 ARCHER HEIGHTS 14 BRIGHTON PARK | Unverified Partially Verified Unverified Verified Verified Verified Verified Verified Verified Verified Verified Verified Unverified | 1/15/2009 - 1/15/2009 - 1/15/2009 - 1/15/2009 - 1/15/2009 - 1/2/31/1929 - 1/15/2009 - 1/15/2009 - 1/15/2009 - |
| 17-31-213-014-0000 16-36-203-017-0000 16-24-315-014-0000 19-22-108-012-0000 19-22-108-003-0000 19-22-108-003-0000 19-22-108-003-0000 19-22-108-010-0000 19-22-108-010-0000 19-22-108-011-0000 19-22-108-011-0000 19-22-108-011-0000 19-22-108-011-0000 19-22-108-011-0000 19-22-108-011-0000 19-17-100-026-0000 19-17-308-041-0000 19-17-308-041-0000 19-11-117-047-0000 19-11-117-047-0000 19-11-110-015-0000 19-11-110-015-0000 19-11-110-015-0000 19-11-110-015-0000 | 3154 S ROBINSON ST 2438 W 34TH PL 2438 W 34TH PL 2860 W CERMAK RD 6429 S CICERO AVE 6411 S CICERO AVE 6411 S CICERO AVE 6417 S CICERO AVE 6417 S CICERO AVE 6417 S CICERO AVE 6418 S CICERO AVE 6438 S CICERO AVE 6438 S CICERO AVE 5616 W 63RD PL 6427 S CICERO AVE 5624 W 63RD PL 6423 S CICERO AVE 5621 S CICERO AVE 5621 W 63RD PL 6423 S CICERO AVE 5621 S CICERO AVE 5631 S CICERO AVE 5632 W 63RD PL 6423 S CICERO AVE 5533 S NARRAGANSETT AVE 5620 W 63RD PL 6122 W 60TH ST 4259 W 55TH ST 3171 W 49TH ST 3953 S PULASKI RD 4712 S KEDZIE AVE | Owned by City | POS-2 RS-3 B3-2 B1-1 B1-1 B1-1 B1-1 B1-1 B1-1 B1-1 B1 | 12 MCKINLEY PARK 12 MCKINLEY PARK 12 MCKINLEY PARK 12 SOUTH LAWNDALE 13 CLEARING 14 CLEARING 15 CLEARING 16 CLEARING 17 CLEARING 18 CLEARING 19 CLEARING 19 CLEARING 19 CLEARING 10 CLEARING 10 CLEARING 11 CLEARING 12 CLEARING 13 CLEARING 14 ARCHER HEIGHTS 15 ARCHER HEIGHTS 16 BRIGHTON PARK 16 GAGE PARK | Unverified Partially Verified Unverified Verified Verified Verified Verified Verified Verified Verified Verified Unverified | 1/15/2009 - 1/15/2009 - 1/15/2009 - 1/15/2009 - 1/15/2009 - 1/2/31/1929 - 1/15/2009 - 1/15/2009 - 1/15/2009 - |
| 17-31-213-014-0000 16-36-203-017-0000 16-36-203-017-0000 19-22-108-012-0000 19-22-108-043-0000 19-22-108-08-0000 19-22-108-003-0000 19-22-108-010-0000 19-22-108-010-0000 19-22-108-011-0000 19-22-108-011-0000 19-22-108-011-0000 19-22-108-011-0000 19-22-108-011-0000 19-22-108-011-0000 19-17-100-026-0000 19-17-308-041-0000 19-11-117-047-0000 19-11-117-047-0000 19-11-117-047-0000 19-11-117-053-0000 19-11-211-503-0000 19-12-115-003-0000 19-11-2115-003-0000 19-11-2115-003-0000 | 3154 S ROBINSON ST 2438 W 34TH PL 2458 W 34TH PL 2460 W CERMAK RD 6429 S CICERO AVE 6411 S CICERO AVE 6411 S CICERO AVE 6419 S CICERO AVE 6417 S CICERO AVE 6411 S CERTOR AVE 6411 S CERTOR AVE 6425 S CICERO AVE 6433 S CICERO AVE 6433 S CICERO AVE 6433 S CICERO AVE 5616 W 63RD PL 6427 S CICERO AVE 5624 W 63RD PL 6423 S CICERO AVE 5635 S CICERO AVE 5635 S ICERO AVE 5635 S INARRAGANSETT AVE 5660 S CICERO AVE 5533 S NARRAGANSETT AVE 5620 W 63RD PL 6122 W 60TH ST 4259 W 55TH ST 3717 W 49TH ST 3953 S PULASKI RD 4712 S KEDZIE AVE 4917 S CAMPBELL AVE 4910 S WESTERN AVE | Owned by City | POS-2 RS-3 83-2 81-1 81-1 81-1 81-1 81-1 81-1 81-1 81 | 12 MCKINLEY PARK 12 MCKINLEY PARK 12 MCKINLEY PARK 12 SOUTH LAWNDALE 13 CLEARING 14 GARFIELD RIDGE 15 GARFIELD RIDGE 16 CLEARING 17 CLEARING 18 CLEARING 19 CLEARING 19 CLEARING 11 CLEARING 11 CLEARING 11 CLEARING 12 CLEARING 13 CLEARING 14 RECHER HEIGHTS 14 ARCHER HEIGHTS 14 BRIGHTON PARK 14 GAGE PARK 14 GAGE PARK | Unverified Partially Verified Unverified Verified Verified Verified Verified Verified Verified Verified Verified Unverified | 1/15/2009 - 1/15/2009 - 1/15/2009 - 1/15/2009 - 1/15/2009 - 1/2/31/1929 - 1/15/2009 - 1/15/2009 - 1/15/2009 - |
| 17-31-213-014-0000 16-36-203-017-0000 16-24-315-014-0000 19-22-108-012-0000 19-22-108-043-0000 19-22-108-008-0000 19-22-108-008-0000 19-22-108-009-0000 19-22-108-019-0000 19-22-108-019-0000 19-22-108-019-0000 19-22-108-019-0000 19-22-108-019-0000 19-22-108-009-0000 19-17-100-026-0000 19-17-100-026-0000 19-17-100-026-0000 19-11-117-047-0000 16-14-106-001-0000 19-11-215-0000 19-11-215-00000 19-11-215-00000 19-11-215-00000 19-11-215-00000 19-11-215-002-0000 19-11-215-002-0000 19-11-215-002-0000 19-11-215-015-0000 19-11-215-015-0000 19-11-215-015-0000 19-11-215-015-0000 | 3154 S ROBINSON ST 2438 W 34TH PL 2486 W CERMAK RD 6429 S CICERO AVE 6411 S CICERO AVE 6411 S CICERO AVE 6412 S CICERO AVE 6417 S CICERO AVE 6413 S CICERO AVE 6413 S CICERO AVE 6413 S CICERO AVE 6425 S CICERO AVE 6425 S CICERO AVE 6426 S CICERO AVE 5616 W 63RD PL 6427 S CICERO AVE 5618 CICERO AVE 5618 CICERO AVE 5619 S CICERO AVE 5611 S CICERO AVE 5612 W 63RD PL 6423 S CICERO AVE 5523 S NARRAGANSETT AVE 5620 W 63RD PL 6122 W 60TH ST 4259 W 55TH ST 3717 W 49TH ST 3953 S PULASKI RD 4712 S KEDZIE AVE 4917 S CAMPBELL AVE 4911 S CAMPBELL AVE 4911 S WESTERN AVE | Owned by City | POS-2 RS-3 B3-2 B1-1 B1-1 B1-1 B1-1 B1-1 B1-1 B1-1 B1 | 12 MCKINLEY PARK 12 MCKINLEY PARK 12 MCKINLEY PARK 12 SOUTH LAWNDALE 13 CLEARING 14 GARFIELD RIDGE 15 CLEARING 16 CLEARING 17 CLEARING 18 CLEARING 19 CLEARING 19 CLEARING 19 CLEARING 10 CLEARING 10 CLEARING 11 CLEARING 12 CLEARING 13 CLEARING 14 GAGE PARK 14 GAGE PARK 14 GAGE PARK 16 GAGE PARK 16 GAGE PARK | Unverified Partially Verified Unverified Verified Verified Verified Verified Verified Verified Verified Verified Verified Unverified | 1/15/2009 - 1/15/2009 - 1/15/2009 - 1/15/2009 - 1/15/2009 - 1/2/31/1929 - 1/15/2009 - 1/15/2009 - 1/15/2009 - |
| 17-31-213-014-0000 16-36-203-017-0000 16-24-315-014-0000 19-22-108-013-0000 19-22-108-043-0000 19-22-108-005-0000 19-22-108-005-0000 19-22-108-005-0000 19-22-108-010-0000 19-22-108-011-0000 19-22-108-011-0000 19-22-108-011-0000 19-22-108-011-0000 19-22-108-011-0000 19-22-108-011-0000 19-17-100-026-0000 19-17-100-026-0000 19-17-308-041-0000 19-17-308-041-0000 19-11-117-047-0000 19-11-117-047-0000 19-11-115-002-0000 19-11-215-002-0000 19-12-215-002-0000 19-12-216-018-0000 19-12-216-018-0000 19-12-215-010-0000 19-12-215-010-0000 | 3154 S ROBINSON ST 2438 W 34TH PL 2438 W 34TH PL 2860 W CERMAK RD 6429 S CICERO AVE 6411 S CICERO AVE 6411 S CICERO AVE 6417 S CICERO AVE 6417 S CICERO AVE 6417 S CICERO AVE 6418 S CICERO AVE 6438 S CICERO AVE 6438 S CICERO AVE 5616 W 63RD PL 6427 S CICERO AVE 5624 W 63RD PL 6423 S CICERO AVE 5621 S CICERO AVE 5621 S CICERO AVE 5621 S CICERO AVE 5631 S CICERO AVE 5632 W G3RD PL 6423 S CICERO AVE 5632 W G3RD PL 6122 W 60TH ST 4259 W 55TH ST 3171 W 49TH ST 3953 S PULASKI RD 4712 S KEDZIE AVE 4910 S WESTERN AVE 4910 S WESTERN AVE 4910 S WESTERN AVE 4915 S CAMPBELL AVE | Owned by City | POS-2 RS-3 B3-2 B1-1 B1-1 B1-1 B1-1 B1-1 B1-1 B1-1 B1 | 12 MCKINLEY PARK 12 MCKINLEY PARK 12 MCKINLEY PARK 12 SOUTH LAWNDALE 13 CLEARING 14 CLEARING 15 CLEARING 16 CLEARING 17 CLEARING 18 CLEARING 19 CLEARING 19 CLEARING 19 CLEARING 10 CLEARING 10 CLEARING 11 CLEARING 12 CLEARING 13 CLEARING 14 MCHER HEIGHTS 15 MCHER HEIGHTS 16 MCHER HEIGHTS 17 MCHER HEIGHTS 18 MCHER HEIGHTS 19 MCHER HEIGHTS 19 MCHER HEIGHTS 10 MCHER HEIGHTS 10 MCHER HEIGHTS 11 MCHER HEIGHTS 12 MCHER HEIGHTS 14 MCHER HEIGHTS 15 MCHER HEIGHTS 16 MCHER HEIGHTS 17 MCHER HEIGHTS 18 MCHER HEIGHTS 18 MCHER HEIGHTS 19 MCHER HEIGHTS 19 MCHER HEIGHTS 10 MCHER HEIGHTS 10 MCHER HEIGHTS 11 MCHER HEIGHTS 11 MCHER HEIGHTS 12 MCHER HEIGHTS 13 MCHER HEIGHTS 14 MCHER HEIGHTS 14 MCHER HEIGHTS 14 MCHER HEIGHTS 15 MCHER HEIGHTS 16 MCHER HEIGHTS 17 MCHER HEIGHTS 18 MCHER HEIGHTS 18 MCHER HEIGHTS 18 MCHER HEIGHTS 19 MCHER HEIGHTS 19 MCHER HEIGHTS 10 MCHER HEIGHTS 11 MC | Unverified Partially Verified Unverified Verified Verified Verified Verified Verified Verified Verified Unverified | 1/15/2009 - 1/15/2009 - 1/15/2009 - 1/15/2009 - 1/15/2009 - 1/15/2009 - 1/15/2009 - 1/15/2009 - |
| 17-31-213-014-0000 16-36-203-017-0000 16-36-203-017-0000 19-22-108-012-0000 19-22-108-03-0000 19-22-108-03-0000 19-22-108-03-0000 19-22-108-005-0000 19-22-108-010-0000 19-22-108-010-0000 19-22-108-010-0000 19-22-108-011-0000 19-22-108-011-0000 19-22-108-011-0000 19-22-108-011-0000 19-17-100-026-0000 19-17-308-041-0000 20-18-207-002-0000 19-11-117-047-0000 16-14-106-001-0000 19-11-215-001-0000 19-11-215-010-0000 19-12-215-010-0000 19-12-215-010-0000 19-12-215-010-0000 19-12-215-010-0000 19-12-215-010-0000 | 3154 S ROBINSON ST 2438 W 34TH PL 2458 W 34TH PL 2860 W CERMAK RD 6429 S CICERO AVE 6411 S CICERO AVE 6411 S CICERO AVE 6419 S CICERO AVE 6419 S CICERO AVE 6411 S CENTRAL AVE 6425 S CICERO AVE 6433 S CICERO AVE 6433 S CICERO AVE 6433 S CICERO AVE 6436 W 63RD PL 6427 S CICERO AVE 5624 W 63RD PL 6423 S CICERO AVE 5625 S CICERO AVE 5635 S NARRAGANSETT AVE 5601 S CICERO AVE 5535 S NARRAGANSETT AVE 5612 W 63RD PL 6122 W 60TH ST 4259 W 55TH ST 3717 W 49TH ST 3953 S PULASKI RD 4712 S KEDZIE AVE 4912 S CAMPBELL AVE 4912 S WESTERN AVE 4912 S WESTERN AVE 4912 S VESTERN AVE 4915 S CAMPBELL AVE 5229 S CICERO AVE | Owned by City | POS-2 RS-3 83-2 B1-1 B1-1 B1-1 B1-1 B1-1 B1-1 B1-1 B1 | 12 MCKINLEY PARK 12 MCKINLEY PARK 12 MCKINLEY PARK 12 SOUTH LAWNDALE 13 CLEARING 14 CLEARING 15 CLEARING 16 CLEARING 17 CLEARING 18 CLEARING 19 CLEARING 19 CLEARING 19 CLEARING 10 CLEARING 10 CLEARING 11 CLEARING 11 CLEARING 12 CLEARING 13 CLEARING 14 ARCHER HEIGHTS 14 BRIGHTON PARK 14 GAGE PARK 15 CLEARING 16 CLEARING 17 CLEARING 18 CLEARI | Unverified Partially Verified Unverified Verified Verified Verified Verified Verified Verified Verified Verified Unverified | 1/15/2009 - 1/15/2009 - 1/15/2009 - 1/15/2009 - 1/15/2009 - 1/15/2009 - 1/15/2009 - 1/15/2009 - |
| 17-31-213-014-0000 16-36-203-017-0000 16-24-315-014-0000 19-22-108-013-0000 19-22-108-043-0000 19-22-108-005-0000 19-22-108-005-0000 19-22-108-005-0000 19-22-108-010-0000 19-22-108-011-0000 19-22-108-011-0000 19-22-108-011-0000 19-22-108-011-0000 19-22-108-011-0000 19-22-108-011-0000 19-17-100-026-0000 19-17-100-026-0000 19-17-308-041-0000 19-17-308-041-0000 19-11-117-047-0000 19-11-117-047-0000 19-11-115-002-0000 19-11-215-002-0000 19-12-215-002-0000 19-12-216-018-0000 19-12-216-018-0000 19-12-215-010-0000 19-12-215-010-0000 | 3154 S ROBINSON ST 2438 W 34TH PL 2486 W CERMAK RD 6429 S CICERO AVE 6411 S CICERO AVE 6411 S CICERO AVE 6419 S CICERO AVE 6417 S CICERO AVE 6417 S CICERO AVE 6418 S CICERO AVE 6418 S CICERO AVE 6425 S CICERO AVE 6433 S CICERO AVE 6433 S CICERO AVE 6426 S CICERO AVE 5616 W 63RD PL 6427 S CICERO AVE 5618 CICERO AVE 5618 S CICERO AVE 5618 S CICERO AVE 5619 S CICERO AVE 5611 S CICERO AVE 5612 W 63RD PL 6122 W 60TH ST 4259 W 55TH ST 3717 W 49TH ST 3953 S PULASKI RD 4712 S KEDZIE AVE 4917 S CAMPBELL AVE 4915 S CSTERN AVE 4915 S WESTERN AVE 4915 S CAMPBELL AVE 4915 S CICERO AVE 4844 S KEDZIE AVE | Owned by City | POS-2 RS-3 B3-2 B1-1 B1-1 B1-1 B1-1 B1-1 B1-1 B1-1 B1 | 12 MCKINLEY PARK 12 MCKINLEY PARK 12 MCKINLEY PARK 12 SOUTH LAWNDALE 13 CLEARING 14 CLEARING 15 CLEARING 16 CLEARING 17 CLEARING 18 CLEARING 19 CLEARING 19 CLEARING 19 CLEARING 10 CLEARING 10 CLEARING 11 CLEARING 12 CLEARING 13 CLEARING 14 MCHER HEIGHTS 15 MCHER HEIGHTS 16 MCHER HEIGHTS 17 MCHER HEIGHTS 18 MCHER HEIGHTS 19 MCHER HEIGHTS 19 MCHER HEIGHTS 10 MCHER HEIGHTS 10 MCHER HEIGHTS 11 MCHER HEIGHTS 12 MCHER HEIGHTS 14 MCHER HEIGHTS 15 MCHER HEIGHTS 16 MCHER HEIGHTS 17 MCHER HEIGHTS 18 MCHER HEIGHTS 18 MCHER HEIGHTS 19 MCHER HEIGHTS 19 MCHER HEIGHTS 10 MCHER HEIGHTS 11 MCHER HEIGHTS 11 MCHER HEIGHTS 12 MCHER HEIGHTS 14 MCHER HEIGHTS 14 MCHER HEIGHTS 15 MCHER HEIGHTS 16 MCHER HEIGHTS 17 MCHER HEIGHTS 18 MCHER HEIGHTS 18 MCHER HEIGHTS 18 MCHER HEIGHTS 19 MCHER HEIGHTS 19 MCHER HEIGHTS 19 MCHER HEIGHTS 19 MCHER HEIGHTS 10 MCHER HEIGHTS 11 MC | Unverified Partially Verified Unverified Verified Unverified | 1/15/2009 - 1/15/2009 - 1/15/2009 - 1/15/2009 - 1/15/2009 - 1/15/2009 - 1/15/2009 - 1/15/2009 - |
| 17-31-213-014-0000 16-36-203-017-0000 16-24-315-014-0000 19-22-108-013-0000 19-22-108-003-0000 19-22-108-003-0000 19-22-108-003-0000 19-22-108-010-0000 19-22-108-010-0000 19-22-108-011-0000 19-22-108-011-0000 19-22-108-011-0000 19-20-203-041-0000 19-20-203-041-0000 19-15-109-044-0000 19-17-100-026-0000 19-17-308-041-0000 19-17-308-041-0000 19-11-117-047-0000 16-14-106-001-0000 19-11-215-002-0000 19-12-215-002-0000 19-12-215-002-0000 19-12-215-002-0000 19-12-215-002-0000 19-11-215-002-0000 19-11-215-002-0000 19-11-215-002-0000 19-11-215-002-0000 19-11-216-013-0000 19-11-216-013-0000 19-11-216-013-0000 19-11-210-013-00000 19-11-210-103-00000 19-11-210-103-00000 19-11-210-103-00000 19-10-310-011-00000 19-10-310-011-00000 19-10-310-011-85-0000 | 3154 S ROBINSON ST 2438 W 34TH PL 2438 W 34TH PL 2860 W CERMAK RD 6429 S CICERO AVE 6411 S CICERO AVE 6411 S CICERO AVE 6412 S CICERO AVE 6413 S CICERO AVE 6413 S CICERO AVE 6413 S CICERO AVE 6431 S CICERO AVE 6433 S CICERO AVE 6433 S CICERO AVE 5616 W 63RD PL 6427 S CICERO AVE 5624 W 63RD PL 6423 S CICERO AVE 5621 S CICERO AVE 5621 S CICERO AVE 5621 S CICERO AVE 5632 W 63RD PL 6122 W 63RD PL 6122 W 60TH ST 4259 W 55TH ST 3717 W 49TH ST 3953 S PULASKI RD 4712 S KEDZIE AVE 4910 S WESTERN AVE 4910 S WESTERN AVE 4912 S WESTERN AVE 4912 S CICERO AVE 5484 S KEDZIE AVE 4484 S KEDZIE AVE 4484 S KEDZIE AVE 4484 S KEDZIE AVE | Owned by City | POS-2 RS-3 83-2 81-1 81-1 81-1 81-1 81-1 81-1 81-1 81 | 12 MCKINLEY PARK 12 MCKINLEY PARK 12 MCKINLEY PARK 12 SOUTH LAWNDALE 13 CLEARING 14 CLEARING 15 CLEARING 16 CLEARING 17 CLEARING 18 CLEARING 19 CLEARING 19 CLEARING 19 CLEARING 10 CLEARING 10 CLEARING 10 CLEARING 11 CLEARING 12 CLEARING 13 CLEARING 14 ARCHER HEIGHTS 15 ARCHER HEIGHTS 16 ARCHER HEIGHTS 17 BRIGHTON PARK 18 GAGE PARK 19 GAGE PARK 19 GAGE PARK 19 GAGE PARK 10 GARFIELD RIDGE 10 BRIGHTON PARK 10 GARFIELD RIDGE 10 BRIGHTON PARK 11 GARFIELD RIDGE 11 BRIGHTON PARK 11 GARFIELD RIDGE | Unverified Partially Verified Unverified Verified Verified Verified Verified Verified Partially Verified Verified Unverified | 1/15/2009 - 1/15/2009 - 1/15/2009 - 1/15/2009 - 1/15/2009 - 1/15/2009 - 1/15/2009 - 1/15/2009 - |
| 17-31-213-014-0000 16-36-203-017-0000 16-36-203-017-0000 19-22-108-012-0000 19-22-108-03-0000 19-22-108-03-0000 19-22-108-03-0000 19-22-108-007-0000 19-22-108-010-0000 19-22-108-010-0000 19-22-108-010-0000 19-22-108-011-0000 19-22-108-011-0000 19-22-108-011-0000 19-22-108-011-0000 19-17-100-026-0000 19-17-100-026-0000 19-17-308-041-0000 20-18-207-002-0000 19-11-117-047-0000 16-14-106-001-0000 19-11-2116-018-0000 19-11-2116-018-0000 19-11-2116-018-0000 19-11-2116-018-0000 19-11-2116-018-0000 19-11-2116-018-0000 19-11-211-018-00000 19-11-211-030-00000 19-10-310-011-00000 19-11-301-030-00000 19-10-310-0118-500000 19-11-215-003-00000 | 3154 S ROBINSON ST 2438 W 34TH PL 2486 W CERMAK RD 6429 S CICERO AVE 6411 S CENTRAL AVE 6425 S CICERO AVE 6433 S CICERO AVE 6433 S CICERO AVE 6433 S CICERO AVE 6436 W 63RD PL 6427 S CICERO AVE 5624 W 63RD PL 6423 S CICERO AVE 5638 NARRAGANSETT AVE 5620 W 63RD PL 6122 W 60TH ST 4259 W 5STH ST 3717 W 49TH ST 3953 S PULASKI RD 4712 S KEDZIE AVE 4912 S WESTERN AVE 4912 S WESTERN AVE 4912 S WESTERN AVE 4912 S CAMPBELL AVE 5229 S CICERO AVE 5229 S CICERO AVE 4844 S KEDZIE AVE | Owned by City | POS-2 RS-3 B3-2 B1-1 B1-1 B1-1 B1-1 B1-1 B1-1 B1-1 B1 | 12 MCKINLEY PARK 12 MCKINLEY PARK 12 MCKINLEY PARK 12 SOUTH LAWNDALE 13 CLEARING 14 CLEARING 15 CLEARING 16 CLEARING 17 CLEARING 18 CLEARING 19 CLEARING 19 CLEARING 19 CLEARING 10 CLEARING 10 CLEARING 11 CLEARING 11 CLEARING 12 CLEARING 13 CLEARING 14 ARCHER HEIGHTS 14 ARCHER HEIGHTS 14 BRIGHTON PARK 14 GAGE PARK 14 GAGE PARK 14 GAGE PARK 14 GAGF PARK 14 GAGF PARK 14 GARFIELD RIDGE 14 BRIGHTON PARK 14 GAGF PARK 15 CAGF PARK 16 CAGF PARK 17 CAGF PARK 18 CAGF PARK | Unverified Partially Verified Unverified | 1/15/2009 - 1/15/2009 - 1/15/2009 - 1/15/2009 - 1/15/2009 - 1/15/2009 - 1/15/2009 - 1/15/2009 - |
| 17-31-213-014-0000 16-36-203-017-0000 16-24-315-014-0000 19-22-108-043-0000 19-22-108-043-0000 19-22-108-005-0000 19-22-108-005-0000 19-22-108-007-0000 19-22-108-011-0000 19-22-108-011-0000 19-22-108-011-0000 19-22-108-011-0000 19-22-108-011-0000 19-22-108-011-0000 19-15-109-044-0000 19-15-109-044-0000 19-17-100-026-0000 19-17-308-041-0000 19-17-308-041-0000 19-11-210-030-0000 19-11-210-030-0000 19-11-215-001-0000 19-12-215-001-0000 19-11-215-010000 19-11-211-001-0000 19-11-211-001-0000 19-11-211-001-0000 19-11-211-001-0000 19-11-211-001-0000 19-11-215-011-0000 19-11-215-011-0000 19-11-215-011-0000 19-11-215-011-0000 19-11-215-010-0000 19-11-215-010-0000 19-11-215-010-0000 19-11-215-010-0000 19-11-215-010-0000 19-11-215-010-0000 19-11-215-010-0000 19-11-215-010-0000 | 3154 S ROBINSON ST 2438 W 34TH PL 2860 W CERMAK RD 6429 S CICERO AVE 6411 S CICERO AVE 6411 S CICERO AVE 6417 S CICERO AVE 6417 S CICERO AVE 6417 S CICERO AVE 6418 S CICERO AVE 6418 S CICERO AVE 6438 S CICERO AVE 6438 S CICERO AVE 6438 S CICERO AVE 5616 W 63RD PL 6427 S CICERO AVE 5624 W 63RD PL 6427 S CICERO AVE 5638 NARRAGANSETT AVE 56020 W 63RD PL 6122 W 60TH ST 4259 W 55TH ST 3717 W 49TH ST 3953 S PULASKI RD 4712 S KEDZIE AVE 4910 S WESTERN AVE 4910 S WESTERN AVE 4912 S WESTERN AVE 4912 S VESTERN AVE 4915 S CAMPBELL AVE 4915 C CAMPBELL AVE 4916 S CAMPBELL AVE 4919 S CAMPBELL AVE | Owned by City | POS-2 RS-3 B3-2 B1-1 B1-1 B1-1 B1-1 B1-1 B1-1 B1-1 B1 | 12 MCKINLEY PARK 12 MCKINLEY PARK 12 MCKINLEY PARK 12 SOUTH LAWNDALE 13 CLEARING 14 CLEARING 15 CLEARING 16 CLEARING 17 CLEARING 18 CLEARING 19 CLEARING 19 CLEARING 19 CLEARING 10 CLEARING 10 CLEARING 10 CLEARING 11 CLEARING 12 CLEARING 13 CLEARING 14 ARCHER HEIGHTS 15 ARCHER HEIGHTS 16 ARCHER HEIGHTS 16 ARCHER HEIGHTS 17 ARCHER HEIGHTS 18 BRIGHTON PARK 18 GAGE PARK 19 GAGE PARK 19 GAGE PARK 19 GAGE PARK 10 GAGE PARK 10 GAGE PARK 11 GAGE PARK 11 GAGE PARK 12 GAGE PARK 13 GAGE PARK 14 GAGE PARK 14 GAGE PARK 14 GAGE PARK 15 GAGE PARK 16 GAGE PARK 17 GAGE PARK 18 GAGE PARK | Unverified Partially Verified Unverified | 1/15/2009 - 1/15/2009 - 1/15/2009 - 1/15/2009 - 1/15/2009 - 1/15/2009 - 1/15/2009 - 1/15/2009 - |
| 17-31-213-014-0000 16-36-203-017-0000 16-24-315-014-0000 19-22-108-013-0000 19-22-108-003-0000 19-22-108-003-0000 19-22-108-003-0000 19-22-108-003-0000 19-22-108-013-0000 19-22-108-013-0000 19-22-108-013-0000 19-22-108-011-0000 19-20-203-041-0000 19-20-203-030-0000 19-15-109-044-0000 19-17-100-026-0000 19-17-308-041-0000 19-17-308-041-0000 19-11-117-047-0000 19-11-117-047-0000 19-11-117-047-0000 19-11-215-003-0000 19-12-215-003-0000 19-12-215-003-0000 19-11-215-003-0000 19-11-215-003-0000 19-11-215-003-0000 19-11-215-003-0000 19-11-215-003-0000 19-11-215-003-0000 19-11-215-003-0000 19-11-215-003-0000 19-11-215-003-0000 19-11-215-003-0000 19-11-215-003-0000 19-11-215-003-0000 19-11-215-003-0000 19-11-215-003-0000 19-11-215-003-0000 19-11-215-003-0000 19-11-215-003-0000 19-11-215-003-0000 19-11-215-003-0000 19-11-215-003-0000 19-11-215-003-0000 | 3154 S ROBINSON ST 2438 W 34TH PL 2438 W 34TH PL 2860 W CERMAK RD 6429 S CICERO AVE 6411 S CICERO AVE 6411 S CICERO AVE 6412 S CICERO AVE 6413 S CICERO AVE 6413 S CICERO AVE 6413 S CICERO AVE 6413 S CICERO AVE 6433 S CICERO AVE 6433 S CICERO AVE 5616 W 63RD PL 6427 S CICERO AVE 5624 W 63RD PL 6423 S CICERO AVE 5621 S CICERO AVE 5621 S CICERO AVE 5621 S CICERO AVE 5638 S NARRAGANSETT AVE 5620 W 63RD PL 6122 W 60TH ST 4259 W 55TH ST 3717 W 49TH ST 3953 S PULASKI RD 4712 S KEDZIE AVE 4910 S WESTERN AVE 4910 S WESTERN AVE 4912 S WESTERN AVE 4912 S CICERO AVE 4844 S KEDZIE AVE 4844 S KEDZIE AVE 4844 S KEDZIE AVE 4846 S WESTERN AVE 4919 S CAMPBELL AVE 4921 S CAMPBELL AVE 4922 S ARTESIAN AVE 4916 S WESTERN AVE | Owned by City | POS-2 RS-3 B3-2 B1-1 B1-1 B1-1 B1-1 B1-1 B1-1 B1-1 B1 | 12 MCKINLEY PARK 12 MCKINLEY PARK 12 MCKINLEY PARK 12 SOUTH LAWNDALE 13 CLEARING 14 CLEARING 15 CLEARING 16 CLEARING 17 CLEARING 18 CLEARING 19 CLEARING 19 CLEARING 19 CLEARING 10 CLEARING 10 CLEARING 10 CLEARING 11 CLEARING 12 CLEARING 13 CLEARING 14 ARCHER HEIGHTS 15 MERGHTON PARK 16 GAGE PARK 16 GAGE PARK 17 GAGE PARK 18 GAGE PARK 19 GARFIELD RIDGE 19 BRIGHTON PARK 19 GAGE PARK 10 GARFIELD RIDGE 10 BRIGHTON PARK 11 GAGE PARK 12 GAGE PARK 13 GAGE PARK 14 GAGE PARK 15 GAGE PARK 16 GAGE PARK 17 GAGE PARK 18 GAGE PARK 19 GAGE PARK 19 GAGE PARK 19 GAGE PARK 10 GAGE PARK 11 GAGE PARK | Unverified Partially Verified Unverified Verified Verified Verified Verified Partially Verified Verified Verified Unverified | 1/15/2009 - 1/15/2009 - 1/15/2009 - 1/15/2009 - 1/15/2009 - 1/15/2009 - 1/15/2009 - 1/15/2009 - |
| 17-31-213-014-0000 16-36-203-017-0000 16-36-203-017-0000 19-22-108-012-0000 19-22-108-012-0000 19-22-108-012-0000 19-22-108-012-0000 19-22-108-012-0000 19-22-108-012-0000 19-22-108-012-0000 19-22-108-012-0000 19-22-108-012-0000 19-22-108-012-0000 19-22-108-012-0000 19-22-108-012-0000 19-12-108-002-0000 19-12-108-002-0000 19-11-100-026-0000 19-11-100-026-0000 19-11-100-0000 19-11-100-0000 19-11-100-0000 19-11-11-0000 19-11-215-001-0000 19-11-215-001-0000 19-11-215-001-0000 19-11-215-001-0000 19-11-215-001-0000 19-11-215-001-0000 19-11-215-001-0000 19-11-215-001-0000 19-11-215-001-0000 19-11-215-001-0000 19-11-215-001-0000 19-11-215-001-0000 19-11-215-001-0000 19-11-215-001-0000 19-11-215-001-0000 19-11-215-001-0000 19-11-215-001-0000 19-11-215-001-0000 19-11-215-001-0000 19-11-215-001-0000 19-11-215-002-0000 19-11-215-002-0000 19-11-216-020-0000 | 3154 S ROBINSON ST 2438 W 34TH PL 2486 W CERMAK RD 6429 S CICERO AVE 6411 S CENTRAL AVE 6425 S CICERO AVE 6431 S CICERO AVE 6431 S CICERO AVE 6436 W 63RD PL 6427 S CICERO AVE 5624 W 63RD PL 6423 S CICERO AVE 5628 W 63RD PL 6423 S CICERO AVE 5638 NARRAGANSETT AVE 5601 S CICERO AVE 5610 S CICERO AVE 5701 S CAMPBELL AVE 5701 S CAMPBELL AVE 5701 S CECRO AVE 5701 S C | Owned by City | POS-2 RS-3 B3-2 B1-1 B1-1 B1-1 B1-1 B1-1 B1-1 B1-1 B1 | 12 MCKINLEY PARK 12 MCKINLEY PARK 12 MCKINLEY PARK 12 SOUTH LAWNDALE 13 CLEARING 14 CLEARING 15 CLEARING 16 CLEARING 17 CLEARING 18 CLEARING 19 CLEARING 19 CLEARING 19 CLEARING 10 CLEARING 10 CLEARING 10 CLEARING 11 CLEARING 11 CLEARING 12 CLEARING 13 WEST ELSDON 14 ARCHER HEIGHTS 14 RECHER HEIGHTS 14 RECHER HEIGHTS 14 GAGE PARK 14 BRIGHTON PARK | Unverified Partially Verified Unverified | 1/15/2009 - 1/15/2009 - 1/15/2009 - 1/15/2009 - 1/15/2009 - 1/15/2009 - 1/15/2009 - 1/15/2009 - |
| 17-31-213-014-0000 16-36-203-017-0000 16-24-315-014-0000 19-22-108-043-0000 19-22-108-043-0000 19-22-108-005-0000 19-22-108-005-0000 19-22-108-007-0000 19-22-108-010-0000 19-22-108-011-0000 19-22-108-013-0000 19-22-108-013-0000 19-22-108-013-0000 19-22-108-013-0000 19-22-108-013-0000 19-15-109-044-0000 19-17-100-026-0000 19-17-100-026-0000 19-17-308-041-0000 19-17-308-041-0000 19-11-210-030-0000 19-11-215-001-0000 19-12-215-001-0000 19-12-215-001-0000 19-12-215-001-0000 19-12-215-001-0000 19-12-215-001-0000 19-12-215-001-0000 19-12-215-001-0000 19-12-215-001-0000 19-12-215-001-0000 19-12-215-001-0000 19-12-215-001-0000 19-12-215-001-0000 19-12-215-001-0000 19-12-215-001-0000 19-12-215-001-0000 19-12-215-001-0000 19-12-215-001-0000 19-12-215-001-0000 19-12-215-001-0000 19-12-215-001-0000 19-12-215-001-0000 19-12-215-001-0000 19-12-215-001-0000 | 3154 S ROBINSON ST 2438 W 34TH PL 2438 W 34TH PL 2860 W CERMAK RD 6429 S CICERO AVE 6411 S CICERO AVE 6411 S CICERO AVE 6411 S CICERO AVE 6417 S CICERO AVE 6417 S CICERO AVE 6418 S CICERO AVE 6418 S CICERO AVE 6438 S CICERO AVE 6438 S CICERO AVE 6438 S CICERO AVE 6438 S CICERO AVE 5616 W 63RD PL 6427 S CICERO AVE 5624 W 63RD PL 6428 S CICERO AVE 5638 S NARRAGANSETT AVE 5601 W 63RD PL 6122 W 60TH ST 4259 W 55TH ST 3717 W 49TH ST 3953 S PULASKI RD 4712 S KEDZIE AVE 4910 S WESTERN AVE 4910 S WESTERN AVE 4915 S CAMPBELL AVE 4915 S CAMPBELL AVE 4919 S CAMPBELL AVE 4919 S CAMPBELL AVE 4919 S CAMPBELL AVE 4922 S ARTESIAN AVE 4916 S WESTERN AVE 4916 S VESTERN AVE 4916 S WESTERN AVE 4916 S WESTERN AVE 4916 S WESTERN AVE 4916 S WESTERN AVE | Owned by City | POS-2 RS-3 B3-2 B1-1 B1-1 B1-1 B1-1 B1-1 B1-1 B1-1 B1 | 12 MCKINLEY PARK 12 MCKINLEY PARK 12 MCKINLEY PARK 12 SOUTH LAWNDALE 13 CLEARING 14 CLEARING 15 CLEARING 16 CLEARING 17 CLEARING 18 CLEARING 19 CLEARING 19 CLEARING 19 CLEARING 10 CLEARING 10 CLEARING 10 CLEARING 11 CLEARING 12 CLEARING 13 CLEARING 14 ARCHER HEIGHTS 15 ARCHER HEIGHTS 16 ARCHER HEIGHTS 16 ARCHER HEIGHTS 17 ARCHER HEIGHTS 18 GAGE PARK 18 GAGE PARK 19 GAGE PARK 19 GAGE PARK 19 GAGE PARK 10 GAGE PARK 11 GAGE PARK 11 GAGE PARK 12 GAGE PARK 13 GAGE PARK 14 GAGE PARK 15 GAGE PARK 16 GAGE PARK 17 GAGE PARK 18 GAGE PARK 18 GAGE PARK 18 GAGE PARK 18 GAGE PARK 19 GAGE PARK 19 GAGE PARK 19 GAGE PARK 10 GAGE PARK 10 GAGE PARK 11 GAGE PARK 12 GAGE PARK 13 GAGE PARK 14 GAGE PARK 14 GAGE PARK 14 GAGE PARK 14 GAGE PARK 15 GAGE PARK 16 GAGE PARK 17 GAGE PARK 18 GAGE PARK | Unverified Partially Verified Unverified Verified Verified Verified Verified Verified Verified Verified Verified Unverified | 1/15/2009 - 1/15/2009 - 1/15/2009 - 1/15/2009 - 1/15/2009 - 1/15/2009 - 1/15/2009 - 1/15/2009 - |
| 17-31-213-014-0000 16-36-203-017-0000 16-24-315-014-0000 19-22-108-012-0000 19-22-108-008-0000 19-22-108-008-0000 19-22-108-009-0000 19-22-108-010-0000 19-22-108-010-0000 19-22-108-011-0000 19-22-108-011-0000 19-22-108-011-0000 19-22-108-011-0000 19-22-108-011-0000 19-22-108-011-0000 19-22-108-011-0000 19-17-100-026-0000 19-17-308-041-0000 19-17-308-041-0000 19-17-308-041-0000 19-11-117-047-0000 19-11-117-047-0000 19-11-215-001-0000 19-11-215-001-0000 19-11-215-001-0000 19-11-215-001-0000 19-11-215-001-0000 19-11-215-001-0000 19-11-215-001-0000 19-11-215-001-0000 19-11-215-001-0000 19-11-215-001-0000 19-11-215-001-0000 19-11-215-001-0000 19-11-215-001-0000 19-11-215-001-0000 19-11-215-001-0000 19-11-215-001-0000 19-11-215-001-0000 19-11-215-001-0000 19-11-215-001-0000 19-11-215-001-0000 19-11-215-001-0000 19-11-215-001-0000 19-11-215-001-0000 19-11-215-001-0000 19-11-215-001-0000 19-11-215-001-0000 | 3154 S ROBINSON ST 2438 W 34TH PL 2438 W 34TH PL 24860 W CERMAK RD 6429 S CICERO AVE 6411 S CICERO AVE 6411 S CICERO AVE 6411 S CICERO AVE 6412 S CICERO AVE 6413 S CICERO AVE 6413 S CICERO AVE 6413 S CICERO AVE 6431 S CICERO AVE 6433 S CICERO AVE 6433 S CICERO AVE 5616 W 63RD PL 6427 S CICERO AVE 5624 W 63RD PL 6423 S CICERO AVE 5623 S CICERO AVE 5623 S CICERO AVE 5620 W 63RD PL 6122 W 60TH ST 4259 W 55TH ST 3717 W 49TH ST 3953 S PULASKI RD 4712 S KEDZIE AVE 4910 S WESTERN AVE 4912 S WESTERN AVE 4912 S CICERO AVE 5229 S CICERO AVE 4844 S KEDZIE AVE 4924 S AMFBELL AVE 4925 S CICERO AVE 4844 S KEDZIE AVE 4915 S CAMPBELL AVE 4915 S CAMPBELL AVE 4916 S WESTERN AVE 4918 S WESTERN AVE | Owned by City | POS-2 RS-3 B3-2 B1-1 B1-1 B1-1 B1-1 B1-1 B1-1 B1-1 B1 | 12 MCKINLEY PARK 12 MCKINLEY PARK 12 MCKINLEY PARK 12 SOUTH LAWNDALE 13 CLEARING 14 CLEARING 15 CLEARING 16 CLEARING 17 CLEARING 18 CLEARING 19 CLEARING 19 CLEARING 19 CLEARING 10 CLEARING 10 CLEARING 10 CLEARING 11 CLEARING 12 CLEARING 13 CLEARING 14 ARCHER HEIGHTS 15 CLEARING 16 CLEARING 17 CLEARING 18 CLEARING 19 CLEARING 19 CLEARING 10 CLEARING 10 CLEARING 10 CLEARING 11 CLEARING 11 CLEARING 12 CLEARING 13 CLEARING 14 ARCHER HEIGHTS 15 CREATING 16 ARCHER HEIGHTS 16 AGGE PARK 17 CAGE PARK 18 CAGE PARK 19 CA | Unverified Partially Verified Unverified Verified Verified Verified Verified Verified Verified Verified Verified Unverified | 1/15/2009 - 1/15/2009 - 1/15/2009 - 1/15/2009 - 1/15/2009 - 1/15/2009 - 1/15/2009 - 1/15/2009 - |
| 17-31-213-014-0000 16-36-203-017-0000 16-36-203-017-0000 19-22-108-012-0000 19-22-108-012-0000 19-22-108-012-0000 19-22-108-012-0000 19-22-108-012-0000 19-22-108-012-0000 19-22-108-012-0000 19-22-108-012-0000 19-22-108-012-0000 19-22-108-012-0000 19-22-108-012-0000 19-22-108-012-0000 19-12-108-002-0000 19-17-108-026-0000 19-17-308-041-0000 19-11-17-047-0000 16-14-106-001-0000 19-11-215-002-0000 19-12-15-012-0000 19-12-15-002-0000 19-12-15-002-0000 19-12-15-002-0000 19-12-15-002-0000 19-12-15-002-0000 19-12-15-002-0000 19-12-15-002-0000 19-12-15-002-0000 19-12-15-002-0000 19-12-15-002-0000 19-12-115-002-0000 19-12-116-002-0000 19-12-116-002-0000 19-12-116-002-0000 19-12-116-002-0000 19-12-116-002-0000 19-12-116-002-0000 19-12-116-002-0000 19-12-116-002-0000 19-12-116-002-0000 19-12-116-002-0000 19-12-116-002-0000 19-12-116-002-0000 19-12-116-002-0000 19-12-116-002-0000 19-12-116-002-0000 19-12-116-002-0000 | 3154 S ROBINSON ST 2438 W 34TH PL 2486 W CERMAK RD 6429 S CICERO AVE 6411 S CICERO AVE 6413 S CICERO AVE 6425 S CICERO AVE 6436 S CICERO AVE 6426 S CICERO AVE 6561 W G3RD PL 6427 S CICERO AVE 5620 W G3RD PL 6423 S CICERO AVE 5635 S NARRAGANSETT AVE 5620 W G3RD PL 6122 W 60TH ST 4259 W 55TH ST 3717 W 49TH ST 3953 S PULASKI RD 4712 S KEDZIE AVE 4917 S CAMPBELL AVE 4912 S WESTERN AVE 4912 S WESTERN AVE 4915 S CAMPBELL AVE 4923 S ASTESIAN AVE 4924 S ARTESIAN AVE 4916 S WESTERN AVE 4925 S ARTESIAN AVE 4916 S WESTERN AVE 4926 W WESTERN AVE 4927 S CAMPBELL AVE 4928 S ARTESIAN AVE 4928 S ARTESIAN AVE 4928 S WESTERN AVE 4938 S WESTERN AVE | Owned by City | POS-2 RS-3 B3-2 B1-1 B1-1 B1-1 B1-1 B1-1 B1-1 B1-1 B1 | 12 MCKINLEY PARK 12 MCKINLEY PARK 12 MCKINLEY PARK 12 SOUTH LAWNDALE 13 CLEARING 14 CLEARING 15 CLEARING 16 CLEARING 17 CLEARING 18 CLEARING 19 CLEARING 19 CLEARING 19 CLEARING 10 CLEARING 10 CLEARING 10 CLEARING 11 CLEARING 11 CLEARING 12 CLEARING 13 WEST ELSDON 14 ARCHER HEIGHTS 14 ARCHER HEIGHTS 14 RECHER HEIGHTS 14 RACHER HEIGHTS 14 GAGE PARK 15 GARD 15 GARD 15 GARD 15 GARD 15 GARD 16 GARD 16 GARD 17 GARD 18 GARD 1 | Unverified Partially Verified Unverified | 1/15/2009 - 1/15/2009 - 1/15/2009 - 1/15/2009 - 1/15/2009 - 1/15/2009 - 1/15/2009 - 1/15/2009 - |
| 17-31-213-014-0000 16-36-203-017-0000 16-24-315-014-0000 19-22-108-013-0000 19-22-108-003-0000 19-22-108-003-0000 19-22-108-003-0000 19-22-108-007-0000 19-22-108-010-0000 19-22-108-011-0000 19-22-108-011-0000 19-22-108-011-0000 19-22-108-011-0000 19-22-108-011-0000 19-22-108-011-0000 19-13-109-044-0000 19-17-100-026-0000 19-17-308-041-0000 19-17-308-041-0000 19-11-117-047-0000 16-14-106-001-0000 19-11-215-002-0000 19-12-216-018-0000 19-12-216-018-0000 19-12-215-002-0000 19-12-215-002-0000 19-12-215-002-0000 19-12-215-002-0000 19-12-215-002-0000 19-12-215-002-0000 19-12-215-002-0000 19-12-215-002-0000 19-12-215-002-0000 19-12-215-002-0000 19-12-216-021-0000 19-12-216-021-0000 19-12-216-021-0000 19-12-216-021-0000 19-12-216-021-0000 19-12-216-037-0000 19-12-216-037-0000 19-12-216-037-0000 19-10-310-011-00000 19-11-201-042-0000 19-11-210-04000 19-11-210-0000 19-11-216-037-0000 | 3154 S ROBINSON ST 2438 W 34TH PL 2438 W 34TH PL 2860 W CERMAK RD 6429 S CICERO AVE 6411 S CICERO AVE 6411 S CICERO AVE 6411 S CICERO AVE 6417 S CICERO AVE 6417 S CICERO AVE 6417 S CICERO AVE 6418 S CICERO AVE 6438 S CICERO AVE 6438 S CICERO AVE 6438 S CICERO AVE 5616 W 63RD PL 6427 S CICERO AVE 5624 W 63RD PL 6428 S CICERO AVE 5638 NARRAGANSETT AVE 5601 W 63RD PL 6122 W 60TH ST 4259 W 55TH ST 3717 W 49TH ST 3953 S PULASKI RD 4712 S KEDZIE AVE 4910 S WESTERN AVE 4910 S WESTERN AVE 4915 S CAMPBELL AVE 4915 S CAMPBELL AVE 4921 S WESTERN AVE 4921 S ARTESIAN AVE 4844 S KEDZIE AVE 4846 S KEDZIE AVE 4850 S KEDZIE AVE 4818 S WESTERN AVE 4823 S ARTESIAN AVE 4913 S WESTERN AVE 4913 S WESTERN AVE | Owned by City | POS-2 RS-3 B3-2 B1-1 B1-1 B1-1 B1-1 B1-1 B1-1 B1-1 B1 | 12 MCKINLEY PARK 12 MCKINLEY PARK 12 MCKINLEY PARK 12 SOUTH LAWNDALE 13 CLEARING 14 CLEARING 15 CLEARING 16 CLEARING 17 CLEARING 18 CLEARING 19 CLEARING 19 CLEARING 19 CLEARING 10 CLEARING 10 CLEARING 10 CLEARING 11 CLEARING 12 CLEARING 13 CLEARING 14 GAGEPARK 14 GAGE PARK 15 GAGE PARK 16 GAGE PARK 16 GAGE PARK 17 GAGE PARK 18 GAGE PARK 18 GAGE PARK 18 GAGE PARK 19 GAGE PARK 19 GAGE PARK 19 GAGE PARK 10 GAGE PARK 10 GAGE PARK 11 GAGE PARK 12 GAGE PARK 13 GAGE PARK 14 GAGE PARK 15 GAGE PARK 16 GAGE PARK 17 GAGE PARK 18 GAGE PARK 18 GAGE PARK 18 GAGE PARK 18 GAGE PARK 19 GAGE PARK 19 GAGE PARK 10 GAGE PARK 10 GAGE PARK 11 GAGE PARK 12 GAGE PARK 13 GAGE PARK 14 GAGE PARK 14 GAGE PARK 15 GAGE PARK 16 GAGE PARK 17 GAGE PARK 18 GAGE PARK 18 GAGE PARK 19 GAGE PARK 19 GAGE PARK 19 GAGE PARK 10 GAGE PARK 10 GAGE PARK 11 GAGE PARK 11 GAGE PARK 11 GAGE PARK | Unverified Partially Verified Unverified | 1/15/2009 - 1/15/2009 - 1/15/2009 - 1/15/2009 - 1/15/2009 - 1/15/2009 - 1/15/2009 - 1/15/2009 - |
| 17-31-213-014-0000 16-36-203-017-0000 16-24-315-014-0000 19-22-108-012-0000 19-22-108-08-0000 19-22-108-08-0000 19-22-108-005-0000 19-22-108-005-0000 19-22-108-010-0000 19-22-108-010-0000 19-22-108-010-0000 19-22-108-011-0000 19-22-108-011-0000 19-22-108-011-0000 19-22-108-011-0000 19-22-108-011-0000 19-17-100-026-0000 19-17-308-041-0000 19-17-308-041-0000 19-11-201-051-0000 19-11-201-051-0000 19-11-216-010-0000 19-11-216-010-0000 19-11-216-010-0000 19-11-215-002-0000 19-11-215-002-0000 19-11-215-002-0000 19-11-215-002-0000 19-11-215-003-0000 19-11-215-003-0000 19-11-215-003-0000 19-11-215-003-0000 19-11-215-003-0000 19-11-215-003-0000 19-11-215-003-0000 19-11-215-003-0000 19-11-215-003-0000 19-11-215-003-0000 19-11-215-003-0000 19-11-216-021-0000 19-11-216-021-0000 19-11-216-021-0000 19-11-216-037-0000 19-11-216-037-0000 19-11-216-037-0000 19-11-216-037-0000 19-11-216-037-0000 19-11-216-037-0000 19-11-216-037-0000 19-11-216-037-0000 19-11-204-028-0000 | 3154 S ROBINSON ST 2438 W 34TH PL 2438 W 34TH PL 24860 W CERMAK RD 6429 S CICERO AVE 6411 S CICERO AVE 6411 S CICERO AVE 6411 S CICERO AVE 6412 S CICERO AVE 6413 S CICERO AVE 6411 S CERTAL AVE 6425 S CICERO AVE 6431 S CICERO AVE 6433 S CICERO AVE 6433 S CICERO AVE 6433 S CICERO AVE 5616 W 63RD PL 6427 S CICERO AVE 5620 W 63RD PL 6423 S CICERO AVE 5620 W 63RD PL 6123 W 60TH ST 4259 W 55TH ST 3717 W 49TH ST 3953 S PULASKI RD 4712 S KEDZIE AVE 4912 S CAMPBELL AVE 4912 S WESTERN AVE 4912 S WESTERN AVE 4912 S CAMPBELL AVE 4922 S ARTESIAN AVE 4922 S ARTESIAN AVE 4918 S WESTERN AVE 4922 S ARTESIAN AVE 4918 S WESTERN AVE 4918 S WESTERN AVE 4923 S ARTESIAN AVE 4918 S WESTERN AVE 4921 S CAMPBELL AVE 4922 S ARTESIAN AVE 4923 S ARTESIAN AVE 4923 S ARTESIAN AVE 4923 S ARTESIAN AVE | Owned by City | POS-2 RS-3 B3-2 B1-1 B1-1 B1-1 B1-1 B1-1 B1-1 B1-1 B1 | 12 MCKINLEY PARK 12 MCKINLEY PARK 12 MCKINLEY PARK 12 SOUTH LAWNDALE 13 CLEARING 14 CLEARING 15 CLEARING 16 CLEARING 17 CLEARING 18 CLEARING 19 CLEARING 19 CLEARING 19 CLEARING 10 CLEARING 10 CLEARING 10 CLEARING 11 CLEARING 12 CLEARING 13 CLEARING 14 ARCHER HEIGHTS 15 CLEARING 16 ARCHER HEIGHTS 16 ARCHER HEIGHTS 17 BRIGHTON PARK 18 GAGE PARK 19 GAGE PARK 19 GAGE PARK 19 GAGE PARK 10 GAGE PARK 10 GAGE PARK 11 GAGE PARK 12 GAGE PARK 13 GAGE PARK 14 GAGE PARK 15 GAGE PARK 16 GAGE PARK 17 GAGE PARK 18 GAGE PARK 19 GAGE PARK 19 GAGE PARK 19 GAGE PARK 10 GAGE PARK 10 GAGE PARK 11 GAGE PARK 11 GAGE PARK 12 GAGE PARK 13 GAGE PARK 14 GAGE PARK 15 GAGE PARK 16 GAGE PARK 16 GAGE PARK 17 GAGE PARK 17 GAGE PARK 18 GAGE PARK 19 G | Unverified Partially Verified Unverified Verified Verified Verified Verified Verified Verified Verified Verified Unverified | 1/15/2009 - 1/15/2009 - 1/15/2009 - 1/15/2009 - 1/15/2009 - 1/15/2009 - 1/15/2009 - 1/15/2009 - 1/15/2009 - 1/15/2009 1/15/2009 |
| 17-31-213-014-0000 16-36-203-017-0000 16-24-315-014-0000 19-22-108-012-0000 19-22-108-012-0000 19-22-108-012-0000 19-22-108-012-0000 19-22-108-012-0000 19-22-108-012-0000 19-22-108-012-0000 19-22-108-012-0000 19-22-108-012-0000 19-22-108-012-0000 19-22-108-012-0000 19-22-108-012-0000 19-22-108-012-0000 19-12-108-002-0000 19-12-108-002-0000 19-11-100-026-0000 19-11-100-026-0000 19-11-100-026-0000 19-11-100-026-0000 19-11-100-0000 19-11-100-0000 19-11-100-0000 19-11-101-0000 19-11-215-001-0000 19-11-215-001-0000 19-11-215-001-0000 19-11-215-001-0000 19-11-215-001-0000 19-11-215-001-0000 19-11-215-001-0000 19-11-216-012-0000 19-11-216-012-0000 19-11-216-012-0000 19-11-216-012-0000 19-11-216-012-0000 19-11-216-012-0000 19-11-216-012-0000 19-11-216-012-0000 19-11-216-012-0000 19-11-216-012-0000 19-11-216-012-0000 19-11-216-012-0000 19-11-216-012-0000 19-11-216-012-0000 19-11-216-012-0000 19-11-216-012-0000 | 3154 S ROBINSON ST 2438 W 34TH PL 2486 W CERMAK RD 6429 S CICERO AVE 6411 S CICERO AVE 6425 S CICERO AVE 6436 S CICERO AVE 6426 S CICERO AVE 6526 W 63RD PL 6427 S CICERO AVE 5620 W 63RD PL 6423 S CICERO AVE 5635 S NARRAGANSETT AVE 5601 S CICERO AVE 5610 S CICERO AVE 5632 W 55TH ST 3717 W 49TH ST 3953 S PULASKI RD 4712 S KEDZIE AVE 4917 S CAMPBELL AVE 4912 S WESTERN AVE 4912 S WESTERN AVE 4912 S WESTERN AVE 4912 S CAMPBELL AVE 4923 S ARTESIAN AVE 4922 S ARTESIAN AVE 4918 S WESTERN AVE 4923 S ARTESIAN AVE 4918 S WESTERN AVE 4923 S ARTESIAN AVE 4923 S ARTESIAN AVE 4923 S ARTESIAN AVE 4923 S ARTESIAN AVE 5227 S CICERO AVE 5016 S CHRISTIANA AVE 5016 S CHRISTIANA AVE 5016 S CHRISTIANA AVE 5016 S CHRISTIANA AVE | Owned by City | POS-2 RS-3 B3-2 B1-1 B1-1 B1-1 B1-1 B1-1 B1-1 B1-1 B1 | 12 MCKINLEY PARK 12 MCKINLEY PARK 12 MCKINLEY PARK 12 SOUTH LAWNDALE 13 CLEARING 14 CLEARING 15 CLEARING 16 CLEARING 17 CLEARING 18 CLEARING 19 CLEARING 19 CLEARING 19 CLEARING 10 CLEARING 10 CLEARING 10 CLEARING 11 CLEARING 11 CLEARING 11 CLEARING 12 CLEARING 13 CLEARING 14 GACHELD RIDGE 14 BRIGHTON PARK 14 GAGE PARK 15 GAGE PARK 16 GAGE PARK 17 GAGE PARK 18 G | Unverified Partially Verified Unverified | 1/15/2009 - 1/15/2009 - 1/15/2009 - 1/15/2009 - 1/15/2009 - 1/15/2009 - 1/15/2009 - 1/15/2009 - |
| 17-31-213-014-0000 16-36-203-017-0000 16-24-315-014-0000 19-22-108-012-0000 19-22-108-003-0000 19-22-108-003-0000 19-22-108-003-0000 19-22-108-003-0000 19-22-108-010-0000 19-22-108-013-0000 19-22-108-013-0000 19-22-108-013-0000 19-22-108-013-0000 19-22-108-013-0000 19-22-108-013-0000 19-22-108-013-0000 19-13-109-044-0000 19-17-100-026-0000 19-17-308-041-0000 19-17-308-041-0000 19-11-117-047-0000 16-14-106-001-0000 19-11-215-002-0000 19-12-216-018-0000 19-12-215-002-0000 19-12-215-002-0000 19-12-215-002-0000 19-12-215-002-0000 19-12-215-002-0000 19-12-215-002-0000 19-12-215-002-0000 19-12-216-002-0000 19-12-216-002-0000 19-12-216-002-0000 19-12-216-002-0000 19-12-216-002-0000 19-12-216-002-0000 19-12-216-002-0000 19-12-216-002-0000 19-12-216-002-0000 19-12-216-002-0000 19-12-216-002-0000 19-11-204-002-0000 19-11-204-002-0000 19-11-204-028-0000 19-11-204-028-0000 19-11-204-028-0000 19-12-23-50-043-0000 | 3154 S ROBINSON ST 2438 W 34TH PL 2438 W 34TH PL 2860 W CERMAK RD 6429 S CICERO AVE 6411 S CICERO AVE 6431 S CICERO AVE 6432 S CICERO AVE 5616 W 63RD PL 6427 S CICERO AVE 5620 W 63RD PL 6423 S CICERO AVE 5621 S CICERO AVE 5621 S CICERO AVE 5632 W GSARD PL 6122 W 60TH ST 4259 W 55TH ST 3171 W 49TH ST 3953 S PULASKI RD 4712 S KEDZIE AVE 4910 S WESTERN AVE 4910 S WESTERN AVE 4915 S CAMPBELL AVE 4915 S CAMPBELL AVE 4915 S CAMPBELL AVE 4916 S WESTERN AVE 4921 S WESTERN AVE 4916 S WESTERN AVE 4916 S WESTERN AVE 4916 S WESTERN AVE 4918 S WESTERN AVE | Owned by City | POS-2 RS-3 B3-2 B1-1 B1-1 B1-1 B1-1 B1-1 B1-1 B1-1 B1 | 12 MCKINLEY PARK 12 MCKINLEY PARK 12 MCKINLEY PARK 12 SOUTH LAWNDALE 13 CLEARING 14 CLEARING 15 CLEARING 16 CLEARING 17 CLEARING 18 CLEARING 19 CLEARING 19 CLEARING 19 CLEARING 10 CLEARING 10 CLEARING 10 CLEARING 11 CLEARING 11 CLEARING 12 CLEARING 13 CLEARING 14 ARCHER HEIGHTS 14 ARCHER HEIGHTS 14 ARCHER HEIGHTS 14 GAGE PARK 14 GAGE P | Unverified Partially Verified Unverified | 1/15/2009 - 1/15/2009 - 1/15/2009 - 1/15/2009 - 1/15/2009 - 1/15/2009 - 1/15/2009 - 1/15/2009 - 1/15/2009 - 1/15/2009 |
| 17-31-213-014-0000 16-36-203-017-0000 16-24-315-014-0000 19-22-108-012-0000 19-22-108-043-0000 19-22-108-08-0000 19-22-108-005-0000 19-22-108-005-0000 19-22-108-010-0000 19-22-108-013-0000 19-22-108-013-0000 19-22-108-013-0000 19-22-108-013-0000 19-22-108-013-0000 19-22-108-013-0000 19-22-108-013-0000 19-17-100-026-0000 19-17-100-026-0000 19-17-308-041-0000 19-17-308-041-0000 19-11-201-053-0000 19-11-216-010-0000 19-11-216-010-0000 19-11-216-010-0000 19-11-215-002-0000 19-12-216-010-0000 19-11-215-002-0000 19-11-215-002-0000 19-11-215-002-0000 19-11-215-003-0000 19-11-215-003-0000 19-11-215-003-0000 19-11-215-003-0000 19-11-216-021-0000 19-11-216-021-0000 19-11-216-021-0000 19-11-216-021-0000 19-11-216-021-0000 19-11-216-021-0000 19-11-216-021-0000 19-11-216-021-0000 19-11-216-021-0000 19-11-216-021-0000 19-11-216-021-0000 19-11-204-028-0000 19-11-204-028-0000 19-11-204-028-0000 19-11-208-028-0000 19-12-208-038-0000 19-12-208-038-0000 19-12-208-038-0000 19-12-208-038-0000 19-12-208-038-0000 19-12-208-038-0000 19-12-208-038-0000 19-12-208-038-0000 | 3154 S ROBINSON ST 2438 W 34TH PL 2438 W 34TH PL 24860 W CERMAK RD 6429 S CICERO AVE 6411 S CICERO AVE 6411 S CICERO AVE 6411 S CICERO AVE 6412 S CICERO AVE 6413 S CICERO AVE 6413 S CICERO AVE 6415 S CICERO AVE 6431 S CICERO AVE 6433 S CICERO AVE 6433 S CICERO AVE 6433 S CICERO AVE 5616 W 63RD PL 6427 S CICERO AVE 5620 W 63RD PL 6423 S CICERO AVE 5620 W 63RD PL 6123 W 65TH ST 353 S NARRAGANSETT AVE 5620 W 63RD PL 6122 W 60TH ST 4259 W 55TH ST 3717 W 49TH ST 3953 S PULASKI RD 4712 S KEDZIE AVE 4912 S CAMPBELL AVE 4912 S CAMPBELL AVE 4912 S CAMPBELL AVE 4915 S CAMPBELL AVE 4925 S CICERO AVE 4844 S KEDZIE AVE 4925 S ARTESIAN AVE 4916 S WESTERN AVE 4916 S WESTERN AVE 4918 S CAMPBELL AVE 4922 S ARTESIAN AVE 4918 S WESTERN AVE | Owned by City | POS-2 RS-3 B3-2 B1-1 B1-1 B1-1 B1-1 B1-1 B1-1 B1-1 B1 | 12 MCKINLEY PARK 12 MCKINLEY PARK 12 MCKINLEY PARK 12 SOUTH LAWNDALE 13 CLEARING 14 CLEARING 15 CLEARING 16 CLEARING 17 CLEARING 18 CLEARING 19 CLEARING 19 CLEARING 19 CLEARING 10 CLEARING 10 CLEARING 10 CLEARING 11 CLEARING 11 CLEARING 12 CLEARING 13 CLEARING 14 ARCHER HEIGHTS 15 ARCHER HEIGHTS 16 ARCHER HEIGHTS 17 BRIGHTON PARK 18 GAGE PARK 19 GAGE PARK 19 GAGE PARK 19 GAGE PARK 10 GAGE PARK 10 GAGE PARK 11 GAGE PARK 11 GAGE PARK 12 GAGE PARK 13 GAGE PARK 14 GAGE PARK 14 GAGE PARK 15 GAGE PARK 16 GAGE PARK 17 GAGE PARK 18 GAGE PARK 19 GAGE PARK 19 GAGE PARK 19 GAGE PARK 19 GAGE PARK 10 GAGE PARK 10 GAGE PARK 11 GAGE PARK 12 GAGE PARK 13 GAGE PARK 14 GAGE PARK 14 GAGE PARK 14 GAGE PARK 15 GAGE PARK 16 GAGE PARK 17 GAGE PARK 18 GAGE PARK 18 GAGE PARK 18 GAGE PARK 19 GAGE PARK 19 GAGE PARK 19 GAGE PARK 10 GAGE PARK 10 GAGE PARK 10 GAGE PARK 11 GAGE PARK 12 GAGE PARK 13 GAGE PARK 14 GAGE PARK 14 GAGE PARK 15 GAGE PARK 16 GAGE PARK 17 GAGE PARK 18 GAGE PARK 18 GAGE PARK 19 GAGE PARK 19 GAGE PARK 19 GAGE PARK 10 GAGE PARK 10 GAGE PARK 10 GAGE PARK 11 GAGE PARK 11 GAGE PARK 11 GAGE PARK 12 GAGE PARK 13 GAGE PARK 14 GAGE PARK 15 GAGE PARK 16 GAGE PARK 17 GAGE PARK 18 GAGE PARK 18 GAGE PARK 19 GAGE PARK 19 GAGE PARK 10 GAGE PARK 10 GAGE PARK 10 GAGE PARK 10 GAGE PARK 11 GAGE PARK 12 GAGE PARK 13 GAGE PARK 14 GAGE PARK 15 GAGE PARK 16 GAGE PARK 17 GAGE PARK 18 GAGE PARK 18 GAGE PARK 19 GAGE PARK 19 GAGE PARK 19 GAGE PARK 10 GAGE PARK 10 GAGE PARK 10 GAGE PARK 10 GAGE PARK 11 G | Unverified Partially Verified Unverified Verified Unverified | 1/15/2009 - 1/15/2009 - 1/15/2009 - 1/15/2009 - 1/15/2009 - 1/15/2009 - 1/15/2009 - 1/15/2009 - 1/15/2009 |
| 17-31-213-014-0000 16-36-203-017-0000 16-24-315-014-0000 19-22-108-012-0000 19-22-108-012-0000 19-22-108-012-0000 19-22-108-012-0000 19-22-108-012-0000 19-22-108-012-0000 19-22-108-012-0000 19-22-108-012-0000 19-22-108-012-0000 19-22-108-012-0000 19-22-108-012-0000 19-22-108-012-0000 19-12-108-002-0000 19-12-108-002-0000 19-11-100-026-0000 19-12-108-002-0000 19-11-100-0000 19-11-100-0000 19-11-100-0000 19-11-100-0000 19-11-100-0000 19-11-100-0000 19-11-11-0000 19-11-11-0000 19-11-11-0000 19-11-11-0000 19-11-11-0000 19-11-11-0000 19-11-11-0000 19-11-11-0000 19-11-11-0000 19-11-11-0000 19-11-11-0000 19-11-11-0000 19-11-11-0000 19-11-11-0000 19-11-11-0000 19-11-11-0000 19-11-11-0000 19-11-11-00000 19-11-11-0000 19-11-11-00000 19-11-11-00000 19-11-11-00000 19-11-11-00000 19-11-11-00000 19-11-11-00000 19-11-11-00000 19-11-11-100000 19-11-100000 19-11-100000 19-11-100000 19-11-100000 19-11-1000000 19-11-1000000 19-11-1000000 19-11-1000000 19-11-10000000000 | 3154 S ROBINSON ST 2438 W 34TH PL 2486 W CERMAK RD 6429 S CICERO AVE 6411 S CICERO AVE 6425 S CICERO AVE 6425 S CICERO AVE 6526 W 63RD PL 6427 S CICERO AVE 5620 W 63RD PL 6423 S CICERO AVE 5631 S CICERO AVE 5632 S NARRAGANSETT AVE 5601 S CICERO AVE 5612 W 63RD PL 6122 W 60TH ST 4259 W 55TH ST 3717 W 49TH ST 3953 S PULASKI RD 4712 S KEDZIE AVE 4917 S CAMPBELL AVE 4912 S WESTERN AVE 4912 S WESTERN AVE 4915 S CAMPBELL AVE 4922 S ARTESIAN AVE 4923 S ARTESIAN AVE 5227 S CICERO AVE 5340 S CHRISTIANA AVE 5227 S CICERO AVE 5341 S WESTERN AVE 5428 S ARTESIAN AVE 5227 S CICERO AVE 5341 S WESTERN AVE 5428 S ARTESIAN AVE 5227 S CICERO AVE 5341 S WESTERN AVE 5227 S CICERO AVE 5343 S ARTESIAN AVE 5227 S CICERO AVE 5345 S SPRINGFIELD AVE 5340 S WOOD ST 6340 S WOOD ST | Owned by City | POS-2 RS-3 83-2 B1-1 B1-1 B1-1 B1-1 B1-1 B1-1 B1-1 B1 | 12 MCKINLEY PARK 12 MCKINLEY PARK 12 MCKINLEY PARK 12 SOUTH LAWNDALE 13 CLEARING 14 CLEARING 15 CLEARING 16 CLEARING 17 CLEARING 18 CLEARING 19 CLEARING 19 CLEARING 19 CLEARING 10 CLEARING 10 CLEARING 10 CLEARING 11 CLEARING 11 CLEARING 11 CLEARING 12 CLEARING 13 CLEARING 14 ARCHER HEIGHTS 14 ARCHER HEIGHTS 14 ARCHER HEIGHTS 14 GAGE PARK 15 GAGE PARK 16 GAGE PARK 16 GAGE PARK 17 GAGE PARK 18 GAGE PARK 18 GAGE PARK 19 GAGE PA | Unverified Partially Verified Unverified | 1/15/2009 - 1/15/2009 - 1/15/2009 - 1/15/2009 - 1/15/2009 - 1/15/2009 - 1/15/2009 - 1/15/2009 - 1/15/2009 |
| 17-31-213-014-0000 16-36-203-017-0000 16-24-315-014-0000 19-22-108-013-0000 19-22-108-043-0000 19-22-108-003-0000 19-22-108-003-0000 19-22-108-003-0000 19-22-108-013-0000 19-22-108-013-0000 19-22-108-013-0000 19-22-108-013-0000 19-22-108-013-0000 19-22-108-013-0000 19-22-108-013-0000 19-22-108-013-0000 19-13-109-044-0000 19-17-100-026-0000 19-17-100-026-0000 19-17-308-041-0000 19-17-308-041-0000 19-11-117-047-0000 19-11-117-047-0000 19-11-117-047-0000 19-11-216-018-0000 19-12-216-018-0000 19-12-215-002-0000 19-12-215-002-0000 19-12-215-002-0000 19-12-215-002-0000 19-11-201-030-0000 19-12-215-002-0000 19-12-215-002-0000 19-12-215-002-0000 19-12-216-018-0000 19-12-216-018-0000 19-12-216-018-0000 19-12-216-018-0000 19-12-216-020-0000 19-12-216-020-0000 19-12-12-00000 19-12-12-00000 19-12-12-00000 19-12-12-00000 19-12-12-00000 19-12-12-00000 19-11-204-029-0000 19-11-204-029-0000 19-11-204-029-0000 19-11-208-028-0000 19-12-208-028-0000 20-19-203-034-0000 20-19-211-041-0000 20-19-211-041-0000 | 3154 S ROBINSON ST 2438 W 34TH PL 2438 W 34TH PL 24860 W CERMAK RD 6429 S CICERO AVE 6411 S CICERO AVE 6411 S CICERO AVE 6411 S CICERO AVE 6412 S CICERO AVE 6413 S CICERO AVE 6413 S CICERO AVE 6413 S CICERO AVE 6431 S CICERO AVE 6433 S CICERO AVE 6433 S CICERO AVE 5616 W 63RD PL 6427 S CICERO AVE 5620 W 63RD PL 6423 S CICERO AVE 5621 S CICERO AVE 5621 S CICERO AVE 5632 W GSARD PL 6122 W 60TH ST 4259 W 55TH ST 3717 W 49TH ST 3953 S PULASKI RD 4712 S KEDZIE AVE 4910 S WESTERN AVE 4910 S WESTERN AVE 4910 S WESTERN AVE 4912 S WESTERN AVE 4912 S WESTERN AVE 4916 S CAMPBELL AVE 4921 S CAMPBELL AVE 4923 S ARTESIAN AVE 4916 S WESTERN AVE 4916 S WESTERN AVE 4918 S WESTERN AVE 4923 S ARTESIAN AVE 5227 S CICERO AVE 5237 S CICERO AVE 5248 S WESTERN AVE 5257 S CICERO AVE 5263 W 4STH ST 5263 W 55TH ST 5264 W | Owned by City | POS-2 RS-3 B3-2 B1-1 B1-1 B1-1 B1-1 B1-1 B1-1 B1-1 B1 | 12 MCKINLEY PARK 12 MCKINLEY PARK 12 MCKINLEY PARK 12 MCKINLEY PARK 13 CLEARING 14 CLEARING 15 CLEARING 16 CLEARING 17 CLEARING 18 CLEARING 19 CLEARING 19 CLEARING 19 CLEARING 10 CLEARING 10 CLEARING 10 CLEARING 11 CLEARING 11 CLEARING 12 CLEARING 13 CLEARING 14 ARCHER HEIGHTS 14 ARCHER HEIGHTS 14 BRIGHTON PARK 14 GAGE PARK 15 GAGE PARK 16 GAGE PARK 16 GAGE PARK 17 GAGE PARK 18 GAGE PARK 19 GAGE PAR | Unverified Partially Verified Verified Verified Verified Verified Verified Verified Verified Verified Unverified Verified Verified Verified | 1/15/2009 - 1/15/2009 - 1/15/2009 - 1/15/2009 - 1/15/2009 - 1/15/2009 - 1/15/2009 - 1/15/2009 - 1/15/2009 - 1/15/2009 - 1/15/2009 1/15/2009 |
| 17-31-213-014-0000 16-36-203-017-0000 16-24-315-014-0000 19-22-108-013-0000 19-22-108-043-0000 19-22-108-08-0000 19-22-108-005-0000 19-22-108-010-0000 19-22-108-010-0000 19-22-108-010-0000 19-22-108-011-0000 19-22-108-011-0000 19-22-108-011-0000 19-22-108-011-0000 19-22-108-011-0000 19-22-108-011-0000 19-17-308-041-0000 19-17-308-041-0000 19-17-308-041-0000 19-11-201-051-0000 19-11-201-051-0000 19-11-201-051-0000 19-11-211-001-0000 19-11-215-002-0000 19-12-216-011-0000 19-11-215-002-0000 19-12-216-011-0000 19-11-215-002-0000 19-11-215-002-0000 19-11-215-002-0000 19-11-215-002-0000 19-11-215-003-0000 19-11-215-003-0000 19-11-215-003-0000 19-11-215-003-0000 19-11-215-003-0000 19-11-216-00000 19-11-216-00000 19-11-216-00000 19-11-216-00000 19-11-216-00000 19-11-216-00000 19-11-216-00000 19-11-216-00000 19-11-216-00000 19-11-216-00000 19-11-204-028-0000 19-11-204-028-0000 19-11-204-028-0000 19-11-204-028-0000 19-12-218-037-0000 20-19-211-037-0000 20-19-211-037-00000 20-19-211-041-00000 20-19-211-041-00000 20-19-211-041-00000 | 3154 S ROBINSON ST 2438 W 34TH PL 2438 W 34TH PL 24860 W CERMAK RD 6429 S CICERO AVE 6411 S CICERO AVE 6425 S CICERO AVE 6433 S CICERO AVE 6433 S CICERO AVE 5616 W 63RD PL 6427 S CICERO AVE 5620 W 63RD PL 6423 S CICERO AVE 5620 W 63RD PL 6123 W 60TH ST 4259 W 55TH ST 3717 W 49TH ST 3953 S PULASKI RD 4712 S KEDZIE AVE 4912 S CAMPBELL AVE 4912 S CAMPBELL AVE 4912 S CAMPBELL AVE 4921 S CAMPBELL AVE 4922 S ARTESIAN AVE 4916 S WESTERN AVE 4918 S WESTERN AVE 4918 S WESTERN AVE 4918 S CAMPBELL AVE 4921 S CAMPBELL AVE 4922 S ARTESIAN AVE 4918 S WESTERN AVE 4921 S CHERNITIANA AVE 5016 S CHRISTIANA AVE 5036 S WOOD ST 6436 S WOOD ST 6436 S WOOD ST 6436 S WOOD ST 6436 S WOOD ST 6648 S WOOD ST 6648 S WOOD ST | Owned by City | POS-2 RS-3 B3-2 B1-1 B1-1 B1-1 B1-1 B1-1 B1-1 B1-1 B1 | 12 MCKINLEY PARK 12 MCKINLEY PARK 12 MCKINLEY PARK 12 SOUTH LAWNDALE 13 CLEARING 14 CLEARING 15 CLEARING 16 CLEARING 17 CLEARING 18 CLEARING 19 CLEARING 19 CLEARING 19 CLEARING 10 CLEARING 10 CLEARING 10 CLEARING 11 CLEARING 11 CLEARING 12 CLEARING 13 CLEARING 14 ARCHER HEIGHTS 15 ARCHER HEIGHTS 16 ARCHER HEIGHTS 17 BRIGHTON PARK 18 GAGE PARK 19 GAGE PARK 19 GAGE PARK 19 GAGE PARK 10 GAGE PARK 10 GAGE PARK 11 GAGE PARK 11 GAGE PARK 12 GAGE PARK 13 GAGE PARK 14 GAGE PARK 14 GAGE PARK 15 GAGE PARK 16 GAGE PARK 17 GAGE PARK 18 GAGE PARK 19 GAGE PARK 19 GAGE PARK 19 GAGE PARK 19 GAGE PARK 10 GAGE PARK 10 GAGE PARK 11 GAGE PARK 12 GAGE PARK 13 GAGE PARK 14 GAGE PARK 14 GAGE PARK 14 GAGE PARK 15 GAGE PARK 16 GAGE PARK 17 GAGE PARK 18 GAGE PARK 19 GAGE PARK 19 GAGE PARK 19 GAGE PARK 10 GAGE PARK 10 GAGE PARK 10 GAGE PARK 11 GAGE PARK 12 GAGE PARK 13 GAGE PARK 14 GAGE PARK 15 GAGE PARK 16 GAGE PARK 17 GAGE PARK 18 GAGE PARK 19 GAGE PARK 19 GAGE PARK 19 GAGE PARK 10 GAGE PARK 10 GAGE PARK 10 GAGE PARK 11 GAGE PARK 12 GAGE PARK 13 GAGE PARK 14 GAGE PARK 15 GAGE PARK 16 GAGE PARK 17 GAGE PARK 18 GAGE PARK 19 GAGE PARK 19 GAGE PARK 19 GAGE PARK 10 GAGE PARK 10 GAGE PARK 10 GAGE PARK 11 GAGE PARK 12 GAGE PARK 13 GAGE PARK 14 GAGE PARK 15 GAGE PARK 16 GAGE PARK 17 GAGE PARK 18 GAGE PARK 19 GAGE PARK 19 GAGE PARK 19 GAGE PARK 10 G | Unverified Partially Verified Unverified Verified Unverified Verified Verified Verified Verified Verified Verified Verified | 1/15/2009 - 1/15/2009 - 1/15/2009 - 1/15/2009 - 1/15/2009 - 1/15/2009 - 1/15/2009 - 1/15/2009 - 1/15/2009 - 1/15/2009 - 1/15/2009 - 1/15/2009 1/15/2009 1/15/2009 |
| 17-31-213-014-0000 16-36-203-017-0000 16-24-315-014-0000 19-22-108-043-0000 19-22-108-043-0000 19-22-108-005-0000 19-22-108-005-0000 19-22-108-007-0000 19-22-108-011-0000 19-22-108-011-0000 19-22-108-013-0000 19-22-108-013-0000 19-22-108-013-0000 19-22-108-013-0000 19-22-108-013-0000 19-13-109-044-0000 19-17-100-026-0000 19-17-100-026-0000 19-17-308-041-0000 19-17-308-041-0000 19-11-101-030-0000 19-11-215-001-0000 19-12-15-001-0000 19-12-15-001-0000 19-12-15-001-0000 19-12-15-001-0000 19-12-15-001-0000 19-12-15-001-0000 19-12-15-001-0000 19-12-15-001-0000 19-12-15-001-0000 19-12-15-001-0000 19-12-15-001-0000 19-12-15-001-0000 19-12-15-001-0000 19-12-15-001-0000 19-12-15-001-0000 19-12-15-001-0000 19-12-15-001-0000 19-12-11-001-00000 19-12-11-001-00000 19-11-101-001-00000 19-11-101-001-00000 19-11-101-001-00000 19-11-101-001-00000 19-11-101-001-00000 19-11-101-001-00000 19-11-101-001-00000 19-11-101-001-00000 19-11-101-001-00000 19-11-101-001-00000 19-11-101-001-00000 19-11-101-001-00000 19-11-101-001-00000 19-11-101-001-00000 19-11-101-001-00000 19-11-101-001-00000 19-11-101-001-00000 19-11-101-001-00000 19-11-101-001-00000 19-11-101-001-00000 19-11-101-001-00000 19-11-101-001-00000 19-11-101-001-00000 19-11-101-001-00000 19-11-101-001-00000 19-11-101-001-00000 19-11-101-001-00000 19-11-101-001-00000 19-11-101-001-00000 19-11-101-001-00000 19-11-101-001-00000 19-11-101-001-00000 19-11-101-001-00000 19-11-101-001-00000 19-11-101-001-00000 19-11-101-00000 19-11-101-00000 19-11-101-00000 19-11-101-00000 19-11-101-00000 19-11-101-00000 19-11-101-00000 19-11-101-00000 19-11-101-00000 19-11-101-00000 19-11-101-00000 19-11-101-00000 19-11-101-00000 19-11-101-00000 19-11-101-00000 19-11-101-00000 19-11-101-00000 19-11-101-0000000000 | 3154 S ROBINSON ST 2438 W 34TH PL 2860 W CERMAK RD 6429 S CICERO AVE 6411 S CICERO AVE 6411 S CICERO AVE 6411 S CICERO AVE 6417 S CICERO AVE 6417 S CICERO AVE 6413 S CICERO AVE 6413 S CICERO AVE 6413 S CICERO AVE 6431 S CERTRAL AVE 6425 S CICERO AVE 6436 S CICERO AVE 6438 S CICERO AVE 5616 W 63RD PL 6427 S CICERO AVE 5620 W 63RD PL 6427 S CICERO AVE 5631 S CICERO AVE 5631 S ANARAGANSETT AVE 5602 W 63RD PL 6122 W 60TH ST 4259 W 55TH ST 3717 W 49TH ST 3953 S PULASKI RD 4712 S KEDZIE AVE 4910 S WESTERN AVE 4911 S CAMPBELL AVE 4910 S WESTERN AVE 4912 S WESTERN AVE 4915 S CAMPBELL AVE 4918 S WESTERN AVE 4919 S CAMPBELL AVE 4918 S WESTERN AVE 4918 S WESTERN AVE 4918 S WESTERN AVE 4918 S WESTERN AVE 4921 S ARTESIAN AVE 4918 S WESTERN AVE 4923 S ARTESIAN AVE 4923 S ARTESIAN AVE 5016 S CHRISTIANA AVE 5016 S CHRISTIANA AVE 5032 W 48TH ST 516 S SPRINGFIELD AVE 6340 S WOOD ST 6448 S WOOD ST | Owned by City | POS-2 RS-3 B3-2 B1-1 B1-1 B1-1 B1-1 B1-1 B1-1 B1-1 B1 | 12 MCKINLEY PARK 12 MCKINLEY PARK 12 MCKINLEY PARK 12 MCKINLEY PARK 13 CLEARING 14 CLEARING 15 CLEARING 16 CLEARING 17 CLEARING 18 CLEARING 19 CLEARING 19 CLEARING 19 CLEARING 19 CLEARING 10 CLEARING 10 CLEARING 10 CLEARING 10 CLEARING 11 CLEARING 11 CLEARING 11 CLEARING 12 CLEARING 13 CLEARING 14 ARCHER HEIGHTS 14 ARCHER HEIGHTS 14 ARCHER HEIGHTS 14 GAGE PARK 15 GAGE PARK 16 GAGE PARK 16 GAGE PARK 17 GAGE PARK 18 GAGE PARK 18 GAGE PARK 19 GAGE PARK | Unverified Partially Verified Unverified Verified Verified Verified Verified Verified Verified Verified | 1/15/2009 - 1/15/2009 - 1/15/2009 - 1/15/2009 - 1/15/2009 - 1/15/2009 - 1/15/2009 - 1/15/2009 - 1/15/2009 - 1/15/2009 - 1/15/2009 |
| 17-31-213-014-0000 16-36-203-017-0000 16-24-315-014-0000 19-22-108-013-0000 19-22-108-043-0000 19-22-108-003-0000 19-22-108-003-0000 19-22-108-003-0000 19-22-108-013-0000 19-22-108-013-0000 19-22-108-013-0000 19-22-108-013-0000 19-22-108-013-0000 19-22-108-013-0000 19-22-108-013-0000 19-22-108-013-0000 19-12-108-013-0000 19-17-100-026-0000 19-17-308-041-0000 19-17-308-041-0000 19-17-308-041-0000 19-11-101-001-0000 19-11-117-047-0000 19-11-216-013-0000 19-12-12-16-013-0000 19-12-15-002-0000 19-12-15-002-0000 19-12-15-002-0000 19-12-13-003-0000 19-12-13-003-0000 19-13-101-0000 19-13-10-11-0000 19-13-10-11-0000 19-13-10-11-0000 19-13-10-11-0000 19-12-16-013-0000 19-12-16-013-0000 19-12-16-013-0000 19-12-16-020-0000 19-11-201-042-0000 19-11-201-042-0000 19-11-201-042-0000 19-11-201-042-0000 19-11-201-029-0000 19-11-208-028-0000 19-12-10-303-0000 20-19-211-041-0000 20-19-211-041-0000 20-19-211-041-0000 20-19-211-041-0000 20-19-211-041-0000 20-19-211-041-0000 20-19-211-041-0000 20-19-211-041-0000 20-19-211-041-0000 20-19-211-041-0000 20-19-211-041-0000 20-19-228-032-0000 20-19-228-032-0000 20-19-228-032-0000 | 3154 S ROBINSON ST 2438 W 34TH PL 2438 W 34TH PL 24860 W CERMAK RD 6429 S CICERO AVE 6411 S CICERO AVE 6411 S CICERO AVE 6411 S CICERO AVE 6412 S CICERO AVE 6413 S CICERO AVE 6413 S CICERO AVE 6413 S CICERO AVE 6413 S CICERO AVE 6431 S CICERO AVE 6433 S CICERO AVE 6433 S CICERO AVE 5616 W 63RD PL 6427 S CICERO AVE 5616 W 63RD PL 6423 S CICERO AVE 5621 S CICERO AVE 5621 S CICERO AVE 5621 S CICERO AVE 5621 S CICERO AVE 5632 N GARD PL 6122 W 60TH ST 4259 W 55TH ST 3717 W 49TH ST 3953 S PULASKI RD 4712 S KEDZIE AVE 4910 S WESTERN AVE 4910 S WESTERN AVE 4912 S WESTERN AVE 4912 S WESTERN AVE 4912 S CICERO AVE 4844 S KEDZIE AVE 4926 S CICERO AVE 4845 S CICERO AVE 4846 S WESTERN AVE 4916 S WESTERN AVE 4921 S CAMPBELL AVE 4922 S ARTESIAN AVE 4918 S WESTERN AVE 4925 S ARTESIAN AVE 5275 CICERO AVE 5284 S WOOD ST 6448 S WOOD ST 6642 S HERMITAGE AVE 6542 S HONDE ST 6636 S HERMITAGE AVE | Owned by City | POS-2 RS-3 B3-2 B1-1 B1-1 B1-1 B1-1 B1-1 B1-1 B1-1 B1 | 12 MCKINLEY PARK 12 MCKINLEY PARK 12 MCKINLEY PARK 12 SOUTH LAWNDALE 13 CLEARING 14 CLEARING 15 CLEARING 16 CLEARING 17 CLEARING 18 CLEARING 19 CLEARING 19 CLEARING 19 CLEARING 10 CLEARING 10 CLEARING 10 CLEARING 11 CLEARING 11 CLEARING 12 CLEARING 13 CLEARING 14 ARCHER HEIGHTS 14 ARCHER HEIGHTS 14 BRIGHTON PARK 14 GAGE PARK 15 GAGE PARK 16 GAGE PARK 17 GAGE PARK 18 GAGE PARK 19 GAGE PA | Unverified Partially Verified Unverified Verified Verified Verified Verified Verified Verified Verified Verified Verified | 1/15/2009 - 1/15/2009 - 1/15/2009 - 1/15/2009 - 1/15/2009 - 1/15/2009 - 1/15/2009 - 1/15/2009 - 1/15/2009 - 1/15/2009 - 1/15/2009 - 1/15/2009 - 1/15/2009 - 1/15/2009 - 1/15/2009 - 1/15/2009 - 1/15/2009 - 1/15/2009 - 1/15/2009 - 1/15/2009 - 1/15/2009 - 1/15/2008 - 1/15/2008 - 1/15/2008 - 1/15/2008 - 1/15/2008 - 1/15/2008 - 1/15/2008 - 1/15/2008 - 1/15/2008 - 1/15/2008 - 1/15/2008 - 1/15/2008 - 1/15/2008 - 1/15/2008 - 1/15/2008 - 1/15/2008 - 1/15/2008 - 1/15/2008 - 1/15/2008 - 1/15/2008 - 1/15/2008 - 1/15/2008 - 1/15/2008 - 1/15/2008 - 1/15/2008 - 1/15/2008 - 1/15/2008 - 1/15/2008 - 1/15/2008 - 1/15/2008 - 1/15/2008 - 1/15/2008 - 1/15/2008 - 1/15/2008 - 1/15/2008 - 1/15/2008 - 1/15/2008 - 1/15/2008 - 1/15/2008 - 1/15/2008 - 1/15/2008 - 1/15/2008 - 1/15/2008 - 1/15/2008 - 1/15/2008 - 1/15/2008 - 1/15/2008 - 1/15/2008 - 1/15/2008 - 1/15/2008 - 1/15/2008 - 1/15/2008 - 1/15/2008 - 1/15/2008 - 1/15/2008 - 1/15/2008 - 1/15/2008 - 1/15/2008 - 1/15/2008 - 1/15/2008 - 1/15/2008 - 1/15/2008 - 1/15/2008 - 1/15/2008 - 1/15/2008 - 1/15/2008 - 1/15/2008 - 1/15/2008 - 1/15/2008 - 1/15/2008 - 1/15/2008 - 1/15/2008 - 1/15/2008 - 1/15/2008 - 1/15/2008 - 1/15/2008 - 1/15/2008 - 1/15/2008 - 1/15/2008 - 1/15/2008 - 1/15/2008 - 1/15/2008 - 1/15/2008 - 1/15/2008 - 1/15/2008 - 1/15/2008 - 1/15/2008 - 1/15/2008 - 1/15/2008 - 1/15/2008 - 1/15/2008 - 1/15/2008 - 1/15/2008 - 1/15/2008 - 1/15/2008 - 1/15/2008 - 1/15/2008 - 1/15/2008 - 1/15/2008 - 1/15/2008 - 1/15/2008 - 1/15/2008 - 1/15/2008 - 1/15/2008 - 1/15/2008 - 1/15/2008 - 1/15/2008 - 1/15/2008 - 1/15/2008 - 1/15/2008 - 1/15/2008 - 1/15/2008 - 1/15/2008 - 1/15/2008 - 1/15/2008 - 1/15/2008 - 1/15/2008 - 1/15/2008 - 1/15/2008 - 1/15/2008 - 1/15/2008 - 1/15/2008 - 1/15/2008 - 1/15/2008 - 1/15/2008 - 1/15/2008 - 1/15/2008 - 1/15/2008 - 1/15/2008 - 1/15/2008 - 1/15/2008 - 1/15/2008 - 1/15/2008 - 1/15/2008 - 1/15/2008 - 1/15/2008 - 1/15/2008 - 1/15/2008 - 1/15/2008 - 1/15/2008 - 1/15/2008 - 1/15/2008 - 1/15/2008 - 1/15/2008 - 1/15/2008 - 1/15/2008 - 1/15/2008 - 1/15/2008 - 1/15/2008 - 1/15/2 |
| 17-31-213-014-0000 16-36-203-017-0000 16-24-315-014-0000 19-22-108-012-0000 19-22-108-043-0000 19-22-108-08-0000 19-22-108-005-0000 19-22-108-005-0000 19-22-108-010-0000 19-22-108-010-0000 19-22-108-011-0000 19-22-108-011-0000 19-22-108-011-0000 19-22-108-011-0000 19-22-108-011-0000 19-17-100-026-0000 19-17-308-041-0000 19-17-308-041-0000 19-17-308-041-0000 19-11-201-051-0000 19-11-201-051-0000 19-11-201-051-0000 19-11-201-051-0000 19-11-211-00000 19-11-216-010-0000 19-11-216-010-0000 19-11-215-001-0000 19-11-215-001-0000 19-11-216-010-0000 19-11-216-010-0000 19-11-216-010-0000 19-11-216-010-0000 19-11-216-010-0000 19-11-216-010-0000 19-11-216-010-0000 19-11-216-010-0000 19-11-216-010-0000 19-11-216-010-0000 19-11-216-010-0000 19-11-216-010-0000 19-11-216-010-0000 19-11-216-010-0000 19-11-216-010-0000 19-11-216-010-0000 19-11-216-010-0000 19-11-216-010-0000 19-11-216-010-0000 19-11-216-010-0000 19-11-216-010-0000 19-11-216-010-0000 19-11-216-010-0000 19-11-216-010-0000 19-11-216-010-0000 19-11-216-010-0000 19-11-216-010-0000 19-11-216-010-0000 19-11-216-010-0000 19-11-216-010-0000 19-11-216-010-0000 19-11-216-010-0000 19-11-216-010-0000 19-11-216-010-0000 19-11-216-010-0000 19-11-216-010-0000 19-11-216-010-0000 19-11-216-010-0000 19-11-216-010-0000 19-11-216-010-0000 19-11-216-010-0000 19-11-216-010-0000 19-11-216-010-0000 19-11-216-010-0000 19-11-216-010-0000 19-11-216-010-0000 19-11-216-010-0000 19-11-216-010-0000 19-11-216-010-0000 19-11-216-010-0000 | 3154 S ROBINSON ST 2438 W 34TH PL 2438 W 34TH PL 24860 W CERMAK RD 6429 S CICERO AVE 6411 S CICERO AVE 6425 S CICERO AVE 6433 S CICERO AVE 6536 W G3RD PL 6427 S CICERO AVE 5616 W G3RD PL 6423 S CICERO AVE 5620 W G3RD PL 6122 W G3RD PL 6123 W G3RD PL 6124 R G3RD PL 6124 R G3RD PL 6125 R G3RD PL 6125 R G3RD PL 6126 R G3RD PL 6127 R G3RD PL 61 | Owned by City | POS-2 RS-3 B3-2 B1-1 B1-1 B1-1 B1-1 B1-1 B1-1 B1-1 B1 | 12 MCKINLEY PARK 12 MCKINLEY PARK 12 MCKINLEY PARK 12 MCKINLEY PARK 12 SOUTH LAWNDALE 13 CLEARING 14 CLEARING 15 CLEARING 16 CLEARING 17 CLEARING 18 CLEARING 19 CLEARING 19 CLEARING 19 CLEARING 10 CLEARING 10 CLEARING 10 CLEARING 11 CLEARING 11 CLEARING 11 CLEARING 12 CLEARING 13 WEST ELSDON 14 ARCHER HEIGHTS 14 ARCHER HEIGHTS 14 RACHER HEIGHTS 14 RAGE PARK 14 GAGE PARK 15 GAGE PARK 16 GAGE PARK 16 GAGE PARK 17 GAGE PARK 18 GAGE PARK 18 GAGE PARK 19 GAGE PARK 1 | Unverified Partially Verified Unverified Verified | 1/15/2009 - 1/15/2009 - 1/15/2009 - 1/15/2009 - 1/15/2009 - 1/15/2009 - 1/15/2009 - 1/15/2009 - 1/15/2009 - 1/15/2009 - 1/15/2009 |
| 17-31-213-014-0000 16-36-203-017-0000 16-24-315-014-0000 19-22-108-043-0000 19-22-108-043-0000 19-22-108-005-0000 19-22-108-005-0000 19-22-108-007-0000 19-22-108-010-0000 19-22-108-011-0000 19-22-108-011-0000 19-22-108-011-0000 19-22-108-011-0000 19-22-108-011-0000 19-22-108-011-0000 19-12-108-010-0000 19-17-100-026-0000 19-17-100-026-0000 19-17-308-041-0000 19-17-308-041-0000 19-11-17-047-0000 16-14-106-001-0000 19-11-117-047-0000 16-14-106-010-0000 19-12-215-001-0000 19-12-215-001-0000 19-12-215-001-0000 19-12-215-001-0000 19-12-215-001-0000 19-12-215-001-0000 19-12-215-001-0000 19-12-215-001-0000 19-12-215-001-0000 19-12-215-001-0000 19-12-215-001-0000 19-12-215-001-0000 19-12-215-001-0000 19-12-216-021-0000 19-12-216-021-0000 19-12-216-021-0000 19-12-216-037-0000 19-12-216-037-0000 19-12-216-037-0000 19-12-216-037-0000 19-12-218-034-0000 19-12-218-034-0000 19-12-218-034-0000 20-19-218-034-0000 20-19-218-034-0000 20-19-218-034-0000 20-19-218-034-0000 20-19-228-032-0000 20-19-228-032-0000 20-18-212-002-0000 20-18-212-002-0000 20-18-212-002-0000 20-18-212-002-0000 20-18-212-002-0000 20-18-212-002-0000 20-18-212-002-0000 20-18-212-002-0000 20-18-212-002-0000 20-18-212-002-0000 20-18-212-002-0000 | 3154 S ROBINSON ST 2438 W 34TH PL 2438 W 34TH PL 2860 W CERMAK RD 6429 S CICERO AVE 6411 S CICERO AVE 6411 S CICERO AVE 6411 S CICERO AVE 6417 S CICERO AVE 6417 S CICERO AVE 6417 S CICERO AVE 6418 S CICERO AVE 6418 S CICERO AVE 6438 S CICERO AVE 6438 S CICERO AVE 6438 S CICERO AVE 5616 W 63RD PL 6427 S CICERO AVE 5624 W 63RD PL 6428 S CICERO AVE 5638 NARRAGANSETT AVE 5602 W 63RD PL 6129 W 60TH ST 4259 W 55TH ST 3717 W 49TH ST 3953 S PULASKI RD 4712 S KEDZIE AVE 4910 S WESTERN AVE 4910 S WESTERN AVE 4915 S CAMPBELL AVE 4915 S CAMPBELL AVE 4915 S CAMPBELL AVE 4918 S WESTERN AVE 4961 S WESTERN AVE 4962 S ARTESIAN AVE 4963 S WESTERN AVE 4963 S WOOD ST 6448 S WOOD ST 6448 S WOOD ST 6448 S WOOD ST 6648 S HERMITAGE AVE 6600 S HERMITAGE AVE 6500 S HERMITAGE AVE | Owned by City | POS-2 RS-3 B3-2 B1-1 B1-1 B1-1 B1-1 B1-1 B1-1 B1-1 B1 | 12 MCKINLEY PARK 12 MCKINLEY PARK 12 MCKINLEY PARK 12 MCKINLEY PARK 13 CLEARING 14 CLEARING 15 CLEARING 16 CLEARING 17 CLEARING 18 CLEARING 19 CLEARING 19 CLEARING 19 CLEARING 19 CLEARING 10 CLEARING 10 CLEARING 10 CLEARING 10 CLEARING 11 CLEARING 11 CLEARING 11 CLEARING 12 CLEARING 13 CLEARING 14 ARCHER HEIGHTS 14 ARCHER HEIGHTS 14 BRIGHTON PARK 14 GAGE PARK 15 GAGE PARK 16 GAGE PARK 16 GAGE PARK 17 GAGE PARK 18 GAGE PARK 18 GAGE PARK 19 GAGE PARK 19 GAGE PARK 10 GAGE PARK 10 GAGE PARK 11 GAGE PARK 12 GAGE PARK 13 GAGE PARK 14 GAGE PARK 15 GAGE PARK 16 GAGE PARK 17 GAGE PARK 18 GAGE PARK 19 GAGE PARK 19 GAGE PARK 10 GAGE PARK 10 GAGE PARK 11 GAGE PARK 12 GAGE PARK 13 GAGE PARK 14 GAGE PARK 14 GAGE PARK 15 GAGE PARK 16 GAGE PARK 17 GAGE PARK 18 GAGE PARK 19 GAGE PARK 19 GAGE PARK 19 GAGE PARK 10 GAGE PARK 10 GAGE PARK 10 GAGE PARK 11 GAGE PARK 11 GAGE PARK 12 GAGE PARK 13 GAGE PARK 14 GAGE PARK 15 GAGE PARK 16 GAGE PARK 17 GAGE PARK 18 GAGE PARK 19 GAGE PARK 19 GAGE PARK 19 GAGE PARK 10 GAGE PARK 10 GAGE PARK 10 GAGE PARK 10 GAGE PARK 11 GAGE PARK 11 GAGE PARK 11 GAGE PARK 12 GAGE PARK 13 GAGE PARK 14 GAGE PARK 15 GAGE PARK 16 GAGE PARK 17 GAGE PARK 18 GAGE PARK 19 GAGE PARK 19 GAGE PARK 19 GAGE PARK 10 GAGE PAR 10 GAGE PAR 11 | Unverified Partially Verified Unverified Verified | 1/15/2009 - 1/15/2009 - 1/15/2009 - 1/15/2009 - 1/15/2009 - 1/15/2009 - 1/15/2009 - 1/15/2009 - 1/15/2009 - 1/15/2009 - 1/15/2009 - 1/15/2009 - 1/15/2009 - 1/15/2009 1/15/2009 1/15/2009 1/15/2009 1/15/2009 1/15/2009 |
| 17-31-213-014-0000 16-36-203-017-0000 16-24-315-014-0000 19-22-108-012-0000 19-22-108-003-0000 19-22-108-003-0000 19-22-108-003-0000 19-22-108-003-0000 19-22-108-013-0000 19-22-108-013-0000 19-22-108-013-0000 19-22-108-013-0000 19-22-108-013-0000 19-22-108-013-0000 19-22-108-013-0000 19-22-108-013-0000 19-13-109-044-0000 19-17-100-026-0000 19-17-308-041-0000 19-17-308-041-0000 19-17-308-041-0000 19-11-211-047-0000 19-11-211-047-0000 19-11-215-003-0000 19-12-215-003-0000 19-12-215-003-0000 19-12-215-003-0000 19-12-215-003-0000 19-12-215-003-0000 19-12-215-003-0000 19-12-215-003-0000 19-12-215-003-0000 19-12-215-003-0000 19-12-216-018-0000 19-12-216-018-0000 19-12-216-018-0000 19-12-216-018-0000 19-12-216-018-0000 19-12-216-018-0000 19-12-216-037-0000 19-12-1042-0000 19-11-201-042-0000 19-11-201-042-0000 19-11-201-042-0000 19-11-201-042-0000 19-11-203-043-0000 19-11-203-043-0000 20-19-211-041-0000 20-18-211-037-0000 20-19-211-041-0000 20-18-212-023-0000 20-19-218-034-0000 20-19-218-034-0000 20-18-212-022-0000 20-18-212-022-0000 20-18-212-022-0000 20-18-212-022-0000 20-18-212-022-0000 20-18-212-022-0000 20-18-214-032-0000 20-18-214-032-0000 20-18-214-032-0000 20-18-214-032-0000 | 3154 S ROBINSON ST 2438 W 34TH PL 2438 W 34TH PL 24860 W CERMAK RD 6495 S CICERO AVE 6411 S CICERO AVE 6411 S CICERO AVE 6411 S CICERO AVE 6412 S CICERO AVE 6413 S CICERO AVE 6413 S CICERO AVE 6413 S CICERO AVE 6413 S CICERO AVE 6433 S CICERO AVE 6433 S CICERO AVE 5616 W 63RD PL 6427 S CICERO AVE 5620 W 63RD PL 6423 S CICERO AVE 5621 S CICERO AVE 5621 S CICERO AVE 5621 S CICERO AVE 5632 N GARD PL 6122 W 60TH ST 4259 W 55TH ST 3717 W 49TH ST 3953 S PULASKI RD 4712 S KEDZIE AVE 4910 S WESTERN AVE 4910 S WESTERN AVE 4912 S WESTERN AVE 4912 S WESTERN AVE 4912 S WESTERN AVE 4912 S CICERO AVE 4844 S KEDZIE AVE 4926 AW 5TH ST 4919 S CAMPBELL AVE 4926 S WESTERN AVE 4921 S CAMPSELL AVE 4921 S CAMPSELL AVE 4922 S ARTESIAN AVE 4918 S WESTERN AVE 4918 S WESTERN AVE 49318 S WESTERN AVE 4932 S ARTESIAN AVE 5016 S C HRISTIANA AVE 5036 S CHRISTIANA AVE 5036 S CHRISTIANA AVE 5036 S CHERSTIANA SE 5603 S HERMITAGE AVE 5603 S HERMITAGE AVE 5603 S HERMITAGE AVE 5603 S HARSHIFIELD AVE 5603 S MARSHIFIELD AVE 5600 S C MISTINITAGE AVE 5600 S MARSHIFIELD AVE | Owned by City Ow | POS-2 RS-3 B3-2 B1-1 B1-1 B1-1 B1-1 B1-1 B1-1 B1-1 B1 | 12 MCKINLEY PARK 12 MCKINLEY PARK 12 MCKINLEY PARK 12 SOUTH LAWNDALE 13 CLEARING 14 CLEARING 15 CLEARING 16 CLEARING 17 CLEARING 18 CLEARING 19 CLEARING 19 CLEARING 19 CLEARING 10 CLEARING 10 CLEARING 10 CLEARING 11 CLEARING 11 CLEARING 12 CLEARING 13 CLEARING 14 ARCHER HEIGHTS 14 ARCHER HEIGHTS 15 ARCHER HEIGHTS 16 ARCHER HEIGHTS 17 ARCHER HEIGHTS 18 BRIGHTON PARK 18 GAGE PARK 19 GAGE PARK 19 GAGE PARK 19 GAGE PARK 19 GAGE PARK 10 GAGE PARK 10 GAGE PARK 11 GAGE PARK 11 GAGE PARK 12 GAGE PARK 13 GAGE PARK 14 GAGE PARK 14 GAGE PARK 14 GAGE PARK 15 GAGE PARK 16 GAGE PARK 17 GAGE PARK 18 GAGE PARK 19 GAGE PARK 19 GAGE PARK 19 GAGE PARK 10 GAGE PARK 11 GAGE PARK 11 GAGE PARK 12 GAGE PARK 13 GAGE PARK 14 GAGE PARK 14 GAGE PARK 15 GAGE PARK 16 GAGE PARK 17 GAGE PARK 18 GAGE PARK 19 GAGE PARK 19 GAGE PARK 19 GAGE PARK 10 GAGE PARK 10 GAGE PARK 11 GAGE PARK 12 GAGE PARK 13 GAGE PARK 14 GAGE PARK 15 GAGE PARK 16 GAGE PARK 17 GAGE PARK 18 GAGE PARK 19 GAGE PARK 19 GAGE PARK 19 GAGE PARK 19 GAGE PARK 10 GAGE PARK 10 GAGE PARK 10 GAGE PARK 11 GAGE PARK 12 GAGE PARK 13 GAGE PARK 14 GAGE PARK 15 GAGE PARK 16 GAGE PARK 17 GAGE PARK 18 GAGE PARK 19 GAGE PARK 19 GAGE PARK 19 GAGE PARK 10 GAGE PARK 10 GAGE PARK 10 GAGE PARK 11 GAGE PARK 12 GAGE PARK 13 GAGE PARK 14 GAGE PARK 15 GAGE PARK 16 GAGE PARK 17 GAGE PARK 18 GAGE PARK 19 GAGE PARK 19 GAGE PARK 19 GAGE PARK 10 GAGE PARK 10 GAGE PARK 10 GAGE PARK 10 GAGE PARK 11 GAGE PARK 11 GAGE PARK 11 GAGE PARK 12 GAGE PARK 13 GAGE PARK 14 GAGE PARK 15 GAGE PARK 16 GAGE PARK 17 GAGE PARK 18 GAGE PARK 19 GAGE PARK 19 GAGE PARK 19 GAGE PARK 10 GAGE PARK 11 GAGE PARK 11 GAGE PARK 11 GAGE PARK 11 GAGE | Unverified Partially Verified Unverified Verified | 1/15/2009 - 1/15/2009 - 1/15/2009 - 1/15/2009 - 1/15/2009 - 1/15/2009 - 1/15/2009 - 1/15/2009 - 1/15/2009 - 1/15/2009 - 1/15/2009 - 1/15/2009 - 1/15/2009 - 1/15/2009 - 1/15/2009 - 1/15/2009 - 1/15/2009 - 1/15/2009 - 1/15/2009 - 1/15/2009 - 1/15/2009 - 1/15/2008 - 1/15/2008 - 1/15/2008 - 1/15/2008 - 1/15/2008 - 1/15/2008 - 1/15/2008 - 1/15/2008 - 1/15/2008 - 1/15/2008 - 1/15/2008 - 1/15/2008 - 1/15/2008 - 1/15/2008 - 1/15/2008 - 1/15/2008 - 1/15/2008 - 1/15/2008 - 1/15/2008 - 1/15/2008 - 1/15/2008 - 1/15/2008 - 1/15/2008 - 1/15/2008 - 1/15/2008 - 1/15/2008 - 1/15/2008 - 1/15/2008 - 1/15/2008 - 1/15/2008 - 1/15/2008 - 1/15/2008 - 1/15/2008 - 1/15/2008 - 1/15/2008 - 1/15/2008 - 1/15/2008 - 1/15/2008 - 1/15/2008 - 1/15/2008 - 1/15/2008 - 1/15/2008 - 1/15/2008 - 1/15/2008 - 1/15/2008 - 1/15/2008 - 1/15/2008 - 1/15/2008 - 1/15/2008 - 1/15/2008 - 1/15/2008 - 1/15/2008 - 1/15/2008 - 1/15/2008 - 1/15/2008 - 1/15/2008 - 1/15/2008 - 1/15/2008 - 1/15/2008 - 1/15/2008 - 1/15/2008 - 1/15/2008 - 1/15/2008 - 1/15/2008 - 1/15/2008 - 1/15/2008 - 1/15/2008 - 1/15/2008 - 1/15/2008 - 1/15/2008 - 1/15/2008 - 1/15/2008 - 1/15/2008 - 1/15/2008 - 1/15/2008 - 1/15/2008 - 1/15/2008 - 1/15/2008 - 1/15/2008 - 1/15/2008 - 1/15/2008 - 1/15/2008 - 1/15/2008 - 1/15/2008 - 1/15/2008 - 1/15/2008 - 1/15/2008 - 1/15/2008 - 1/15/2008 - 1/15/2008 - 1/15/2008 - 1/15/2008 - 1/15/2008 - 1/15/2008 - 1/15/2008 - 1/15/2008 - 1/15/2008 - 1/15/2008 - 1/15/2008 - 1/15/2008 - 1/15/2008 - 1/15/2008 - 1/15/2008 - 1/15/2008 - 1/15/2008 - 1/15/2008 - 1/15/2008 - 1/15/2008 - 1/15/2008 - 1/15/2008 - 1/15/2008 - 1/15/2008 - 1/15/2008 - 1/15/2008 - 1/15/2008 - 1/15/2008 - 1/15/2008 - 1/15/2008 - 1/15/2008 - 1/15/2008 - 1/15/2008 - 1/15/2008 - 1/15/2008 - 1/15/2008 - 1/15/2008 - 1/15/2008 - 1/15/2008 - 1/15/2008 - 1/15/2008 - 1/15/2008 - 1/15/2008 - 1/15/2008 - 1/15/2008 - 1/15/2008 - 1/15/2008 - 1/15/2008 - 1/15/2008 - 1/15/2008 - 1/15/2008 - 1/15/2008 - 1/15/2008 - 1/15/2008 - 1/15/2008 - 1/15/2008 - 1/15/2008 - 1/15/2008 - 1/15/2008 - 1/15/2008 - 1/15/2008 - 1/15/2 |
| 17-31-213-014-0000 16-36-203-017-0000 16-24-315-014-0000 19-22-108-012-0000 19-22-108-043-0000 19-22-108-08-0000 19-22-108-005-0000 19-22-108-005-0000 19-22-108-010-0000 19-22-108-010-0000 19-22-108-011-0000 19-22-108-011-0000 19-22-108-011-0000 19-22-108-011-0000 19-22-108-011-0000 19-17-100-026-0000 19-17-100-026-0000 19-17-308-041-0000 19-18-207-002-0000 19-11-201-053-0000 19-11-201-053-0000 19-12-216-011-0000 19-11-201-053-0000 19-12-216-011-0000 19-11-201-053-0000 19-12-216-010-0000 19-12-216-010-0000 19-11-201-053-0000 19-12-216-010-0000 19-11-201-053-0000 19-12-216-010-0000 19-11-201-030-0000 19-11-201-030-0000 19-11-201-030-0000 19-11-201-030-0000 19-11-201-030-0000 19-11-201-030-0000 19-11-201-030-0000 19-11-201-030-0000 19-11-201-030-0000 19-11-201-030-0000 19-11-201-030-0000 19-11-201-030-0000 19-11-201-030-0000 19-11-201-030-0000 19-11-201-030-0000 19-11-201-030-0000 19-11-201-030-0000 19-11-201-030-0000 19-11-201-030-0000 19-11-201-030-0000 19-11-201-030-0000 19-11-201-030-0000 19-11-201-030-0000 19-11-201-030-0000 19-11-201-030-0000 19-11-201-030-0000 19-11-201-030-0000 19-11-201-030-0000 19-11-201-030-0000 19-11-201-030-0000 19-11-201-030-0000 19-11-201-030-0000 19-11-201-030-0000 19-11-201-030-0000 19-11-201-030-0000 19-11-201-030-0000 19-11-201-030-0000 19-11-201-030-0000 19-11-201-030-0000 19-11-201-030-0000 19-11-201-030-0000 19-11-201-030-0000 19-11-201-030-0000 19-11-201-030-0000 19-11-201-030-0000 19-11-201-030-0000 19-11-201-030-0000 19-11-201-030-0000 19-11-201-030-0000 19-11-201-030-0000 19-11-201-030-0000 19-11-201-030-0000 19-11-201-030-0000 19-11-201-030-0000 19-11-201-030-0000 19-11-201-030-0000 19-11-201-030-0000 19-11-201-030-0000 19-11-201-030-0000 19-11-201-030-0000 | 3154 S ROBINSON ST 2438 W 34TH PL 24860 W CERMAK RD 6429 S CICERO AVE 6411 S CERTAL AVE 6425 S CICERO AVE 6433 S CICERO AVE 6433 S CICERO AVE 6533 S CICERO AVE 5616 W 63RD PL 6427 S CICERO AVE 5620 W 63RD PL 6423 S CICERO AVE 5631 S CICERO AVE 5631 S CICERO AVE 5631 S HARRAGANSETT AVE 5630 W 55TH ST 3717 W 49TH ST 3953 S PULASKI RD 4712 S KEDZIE AVE 4912 S KEDZIE AVE 4912 S CAMPBELL AVE 4912 S WESTERN AVE 4912 S WESTERN AVE 4912 S CAMPBELL AVE 4921 S CAMPBELL AVE 4922 S ARTESIAN AVE 4922 S ARTESIAN AVE 4923 S ARTESIAN AVE 4924 S W 55TERN AVE 4925 S CICERO AVE 4844 S WESTERN AVE 4925 S CICERO AVE 4845 S WESTERN AVE 4925 S CICERO AVE 4845 S WESTERN AVE 4925 S CICERO AVE 4848 S WESTERN AVE 4925 S CICERO AVE 4848 S WESTERN AVE 4921 S CAMPBELL AVE 4923 S ARTESIAN AVE 4923 S ARTESIAN AVE 4923 S ARTESIAN AVE 4923 S ARTESIAN AVE 5227 S CICERO AVE 6346 S WOOD ST 6448 S WOOD ST 6448 S WOOD ST 6468 S HERMITAGE AVE 6562 S HERMITAGE AVE 5528 S MARSHIFIELD AVE 6666 S HERMITAGE AVE 5528 S WOOD ST 5744 S HERMITAGE AVE | Owned by City Ow | POS-2 RS-3 B3-2 B1-1 B1-1 B1-1 B1-1 B1-1 B1-1 B1-1 B1 | 12 MCKINLEY PARK 12 MCKINLEY PARK 12 MCKINLEY PARK 12 MCKINLEY PARK 12 SOUTH LAWNDALE 13 CLEARING 14 CLEARING 15 CLEARING 16 CLEARING 17 CLEARING 18 CLEARING 19 CLEARING 19 CLEARING 19 CLEARING 10 CLEARING 10 CLEARING 10 CLEARING 11 CLEARING 11 CLEARING 11 CLEARING 11 CLEARING 12 CLEARING 13 WEST ELSDON 14 ARCHER HEIGHTS 14 ARCHER HEIGHTS 14 RACHER HEIGHTS 14 RACHER HEIGHTS 14 GAGE PARK 15 GAGE PARK 16 GAGE PARK 17 GAGE PARK 18 GAGE PARK 19 GAGE PAR | Unverified Partially Verified Unverified Verified | 1/15/2009 - 1/15/2009 - 1/15/2009 - 1/15/2009 - 1/15/2009 - 1/15/2009 - 1/15/2009 - 1/15/2009 - 1/15/2009 - 1/15/2009 - 1/15/2009 - 1/15/2009 - 1/15/2009 - 1/15/2009 - 1/15/2009 - 1/15/2009 - 1/15/2009 - 1/15/2009 - 1/15/2009 - 1/15/2009 - 1/15/2009 - 1/15/2008 - 1/15/2008 - 1/15/2008 - 1/15/2008 - 1/15/2008 - 1/15/2008 - 1/15/2008 - 1/15/2008 - 1/15/2008 - 1/15/2008 - 1/15/2008 - 1/15/2008 - 1/15/2008 - 1/15/2008 - 1/15/2008 - 1/15/2008 - 1/15/2008 - 1/15/2008 - 1/15/2008 - 1/15/2008 - 1/15/2008 - 1/15/2008 - 1/15/2008 - 1/15/2008 - 1/15/2008 - 1/15/2008 - 1/15/2008 - 1/15/2008 - 1/15/2008 - 1/15/2008 - 1/15/2008 - 1/15/2008 - 1/15/2008 - 1/15/2008 - 1/15/2008 - 1/15/2008 - 1/15/2008 - 1/15/2008 - 1/15/2008 - 1/15/2008 - 1/15/2008 - 1/15/2008 - 1/15/2008 - 1/15/2008 - 1/15/2008 - 1/15/2008 - 1/15/2008 - 1/15/2008 - 1/15/2008 - 1/15/2008 - 1/15/2008 - 1/15/2008 - 1/15/2008 - 1/15/2008 - 1/15/2008 - 1/15/2008 - 1/15/2008 - 1/15/2008 - 1/15/2008 - 1/15/2008 - 1/15/2008 - 1/15/2008 - 1/15/2008 - 1/15/2008 - 1/15/2008 - 1/15/2008 - 1/15/2008 - 1/15/2008 - 1/15/2008 - 1/15/2008 - 1/15/2008 - 1/15/2008 - 1/15/2008 - 1/15/2008 - 1/15/2008 - 1/15/2008 - 1/15/2008 - 1/15/2008 - 1/15/2008 - 1/15/2008 - 1/15/2008 - 1/15/2008 - 1/15/2008 - 1/15/2008 - 1/15/2008 - 1/15/2008 - 1/15/2008 - 1/15/2008 - 1/15/2008 - 1/15/2008 - 1/15/2008 - 1/15/2008 - 1/15/2008 - 1/15/2008 - 1/15/2008 - 1/15/2008 - 1/15/2008 - 1/15/2008 - 1/15/2008 - 1/15/2008 - 1/15/2008 - 1/15/2008 - 1/15/2008 - 1/15/2008 - 1/15/2008 - 1/15/2008 - 1/15/2008 - 1/15/2008 - 1/15/2008 - 1/15/2008 - 1/15/2008 - 1/15/2008 - 1/15/2008 - 1/15/2008 - 1/15/2008 - 1/15/2008 - 1/15/2008 - 1/15/2008 - 1/15/2008 - 1/15/2008 - 1/15/2008 - 1/15/2008 - 1/15/2008 - 1/15/2008 - 1/15/2008 - 1/15/2008 - 1/15/2008 - 1/15/2008 - 1/15/2008 - 1/15/2008 - 1/15/2008 - 1/15/2008 - 1/15/2008 - 1/15/2008 - 1/15/2008 - 1/15/2008 - 1/15/2008 - 1/15/2008 - 1/15/2008 - 1/15/2008 - 1/15/2008 - 1/15/2008 - 1/15/2008 - 1/15/2008 - 1/15/2008 - 1/15/2008 - 1/15/2008 - 1/15/2008 - 1/15/2008 - 1/15/2 |
| 17-31-213-014-0000 16-36-203-017-0000 16-24-315-014-0000 19-22-108-012-0000 19-22-108-003-0000 19-22-108-003-0000 19-22-108-003-0000 19-22-108-003-0000 19-22-108-013-0000 19-22-108-013-0000 19-22-108-013-0000 19-22-108-013-0000 19-22-108-013-0000 19-22-108-013-0000 19-22-108-013-0000 19-22-108-013-0000 19-13-109-044-0000 19-17-100-026-0000 19-17-308-041-0000 19-17-308-041-0000 19-17-308-041-0000 19-11-101-001-0000 19-11-117-047-0000 19-11-215-001-0000 19-12-125-001-0000 19-12-125-001-0000 19-12-125-001-0000 19-12-125-001-0000 19-12-125-001-0000 19-12-125-001-0000 19-11-201-030-0000 19-11-201-030-0000 19-11-201-030-0000 19-11-201-030-0000 19-11-201-030-0000 19-11-201-030-0000 19-11-201-042-0000 19-11-201-042-0000 19-11-201-042-0000 19-11-201-042-0000 19-11-201-042-0000 19-11-201-042-0000 19-11-201-043-0000 19-11-201-043-0000 19-11-201-043-0000 19-11-201-043-0000 19-11-201-043-0000 19-11-201-043-0000 19-11-201-043-0000 20-19-211-041-0000 20-19-211-041-0000 20-19-218-034-0000 20-19-218-034-0000 20-19-218-034-0000 20-18-212-022-0000 20-18-212-022-0000 20-18-212-022-0000 20-18-212-022-0000 20-18-214-046-034-0000 20-18-411-032-0000 | 3154 S ROBINSON ST 2438 W 34TH PL 2438 W 34TH PL 24860 W CERMAK RD 6495 S CICERO AVE 6411 S CICERO AVE 6411 S CICERO AVE 6411 S CICERO AVE 6412 S CICERO AVE 6413 S CICERO AVE 6413 S CICERO AVE 6413 S CICERO AVE 6413 S CICERO AVE 6433 S CICERO AVE 6433 S CICERO AVE 5616 W 63RD PL 6427 S CICERO AVE 5620 W 63RD PL 6423 S CICERO AVE 5621 S CICERO AVE 5621 S CICERO AVE 5621 S CICERO AVE 5632 N GARD PL 6122 W 60TH ST 4259 W 55TH ST 3717 W 49TH ST 3953 S PULASKI RD 4712 S KEDZIE AVE 4910 S WESTERN AVE 4910 S WESTERN AVE 4912 S WESTERN AVE 4912 S WESTERN AVE 4912 S WESTERN AVE 4912 S CICERO AVE 4844 S KEDZIE AVE 4926 AW 5TH ST 4919 S CAMPBELL AVE 4926 S WESTERN AVE 4921 S CAMPSELL AVE 4921 S CAMPSELL AVE 4922 S ARTESIAN AVE 4918 S WESTERN AVE 4918 S WESTERN AVE 49318 S WESTERN AVE 4932 S ARTESIAN AVE 5016 S C HRISTIANA AVE 5036 S CHRISTIANA AVE 5036 S CHRISTIANA AVE 5036 S CHERSTIANA SE 5603 S HERMITAGE AVE 5603 S HERMITAGE AVE 5603 S HERMITAGE AVE 5603 S HARSHIFIELD AVE 5603 S MARSHIFIELD AVE 5600 S C MISTINITAGE AVE 5600 S MARSHIFIELD AVE | Owned by City Ow | POS-2 RS-3 B3-2 B1-1 B1-1 B1-1 B1-1 B1-1 B1-1 B1-1 B1 | 12 MCKINLEY PARK 12 MCKINLEY PARK 12 MCKINLEY PARK 12 SOUTH LAWNDALE 13 CLEARING 14 CLEARING 15 CLEARING 16 CLEARING 17 CLEARING 18 CLEARING 19 CLEARING 19 CLEARING 19 CLEARING 10 CLEARING 10 CLEARING 10 CLEARING 11 CLEARING 11 CLEARING 12 CLEARING 13 CLEARING 14 ARCHER HEIGHTS 14 ARCHER HEIGHTS 15 ARCHER HEIGHTS 16 ARCHER HEIGHTS 17 ARCHER HEIGHTS 18 BRIGHTON PARK 18 GAGE PARK 19 GAGE PARK 19 GAGE PARK 19 GAGE PARK 19 GAGE PARK 10 GAGE PARK 10 GAGE PARK 11 GAGE PARK 11 GAGE PARK 12 GAGE PARK 13 GAGE PARK 14 GAGE PARK 14 GAGE PARK 14 GAGE PARK 15 GAGE PARK 16 GAGE PARK 17 GAGE PARK 18 GAGE PARK 19 GAGE PARK 19 GAGE PARK 19 GAGE PARK 10 GAGE PARK 11 GAGE PARK 11 GAGE PARK 12 GAGE PARK 13 GAGE PARK 14 GAGE PARK 14 GAGE PARK 15 GAGE PARK 16 GAGE PARK 17 GAGE PARK 18 GAGE PARK 19 GAGE PARK 19 GAGE PARK 19 GAGE PARK 10 GAGE PARK 10 GAGE PARK 11 GAGE PARK 12 GAGE PARK 13 GAGE PARK 14 GAGE PARK 15 GAGE PARK 16 GAGE PARK 17 GAGE PARK 18 GAGE PARK 19 GAGE PARK 19 GAGE PARK 19 GAGE PARK 19 GAGE PARK 10 GAGE PARK 10 GAGE PARK 10 GAGE PARK 11 GAGE PARK 12 GAGE PARK 13 GAGE PARK 14 GAGE PARK 15 GAGE PARK 16 GAGE PARK 17 GAGE PARK 18 GAGE PARK 19 GAGE PARK 19 GAGE PARK 19 GAGE PARK 10 GAGE PARK 10 GAGE PARK 10 GAGE PARK 11 GAGE PARK 12 GAGE PARK 13 GAGE PARK 14 GAGE PARK 15 GAGE PARK 16 GAGE PARK 17 GAGE PARK 18 GAGE PARK 19 GAGE PARK 19 GAGE PARK 19 GAGE PARK 10 GAGE PARK 10 GAGE PARK 10 GAGE PARK 10 GAGE PARK 11 GAGE PARK 11 GAGE PARK 11 GAGE PARK 12 GAGE PARK 13 GAGE PARK 14 GAGE PARK 15 GAGE PARK 16 GAGE PARK 17 GAGE PARK 18 GAGE PARK 19 GAGE PARK 19 GAGE PARK 19 GAGE PARK 10 GAGE PARK 11 GAGE PARK 11 GAGE PARK 11 GAGE PARK 11 GAGE | Unverified Partially Verified Unverified Verified | 1/15/2009 - 1/15/2009 - 1/15/2009 - 1/15/2009 - 1/15/2009 - 1/15/2009 - 1/15/2009 - 1/15/2009 - 1/15/2009 - 1/15/2009 - 1/15/2009 - 1/15/2009 - 1/15/2009 - 1/15/2009 - 1/15/2009 - 1/15/2009 - 1/15/2009 - 1/15/2009 - 1/15/2009 - 1/15/2009 - 1/15/2009 - 1/15/2008 - 1/15/2008 - 1/15/2008 - 1/15/2008 - 1/15/2008 - 1/15/2008 - 1/15/2008 - 1/15/2008 - 1/15/2008 - 1/15/2008 - 1/15/2008 - 1/15/2008 - 1/15/2008 - 1/15/2008 - 1/15/2008 - 1/15/2008 - 1/15/2008 - 1/15/2008 - 1/15/2008 - 1/15/2008 - 1/15/2008 - 1/15/2008 - 1/15/2008 - 1/15/2008 - 1/15/2008 - 1/15/2008 - 1/15/2008 - 1/15/2008 - 1/15/2008 - 1/15/2008 - 1/15/2008 - 1/15/2008 - 1/15/2008 - 1/15/2008 - 1/15/2008 - 1/15/2008 - 1/15/2008 - 1/15/2008 - 1/15/2008 - 1/15/2008 - 1/15/2008 - 1/15/2008 - 1/15/2008 - 1/15/2008 - 1/15/2008 - 1/15/2008 - 1/15/2008 - 1/15/2008 - 1/15/2008 - 1/15/2008 - 1/15/2008 - 1/15/2008 - 1/15/2008 - 1/15/2008 - 1/15/2008 - 1/15/2008 - 1/15/2008 - 1/15/2008 - 1/15/2008 - 1/15/2008 - 1/15/2008 - 1/15/2008 - 1/15/2008 - 1/15/2008 - 1/15/2008 - 1/15/2008 - 1/15/2008 - 1/15/2008 - 1/15/2008 - 1/15/2008 - 1/15/2008 - 1/15/2008 - 1/15/2008 - 1/15/2008 - 1/15/2008 - 1/15/2008 - 1/15/2008 - 1/15/2008 - 1/15/2008 - 1/15/2008 - 1/15/2008 - 1/15/2008 - 1/15/2008 - 1/15/2008 - 1/15/2008 - 1/15/2008 - 1/15/2008 - 1/15/2008 - 1/15/2008 - 1/15/2008 - 1/15/2008 - 1/15/2008 - 1/15/2008 - 1/15/2008 - 1/15/2008 - 1/15/2008 - 1/15/2008 - 1/15/2008 - 1/15/2008 - 1/15/2008 - 1/15/2008 - 1/15/2008 - 1/15/2008 - 1/15/2008 - 1/15/2008 - 1/15/2008 - 1/15/2008 - 1/15/2008 - 1/15/2008 - 1/15/2008 - 1/15/2008 - 1/15/2008 - 1/15/2008 - 1/15/2008 - 1/15/2008 - 1/15/2008 - 1/15/2008 - 1/15/2008 - 1/15/2008 - 1/15/2008 - 1/15/2008 - 1/15/2008 - 1/15/2008 - 1/15/2008 - 1/15/2008 - 1/15/2008 - 1/15/2008 - 1/15/2008 - 1/15/2008 - 1/15/2008 - 1/15/2008 - 1/15/2008 - 1/15/2008 - 1/15/2008 - 1/15/2008 - 1/15/2008 - 1/15/2008 - 1/15/2008 - 1/15/2008 - 1/15/2008 - 1/15/2008 - 1/15/2008 - 1/15/2008 - 1/15/2008 - 1/15/2008 - 1/15/2008 - 1/15/2008 - 1/15/2008 - 1/15/2008 - 1/15/2 |

| 20-18-403-002-0000 | 1825 W 59TH ST | Owned by City - | B1-1 | 15 WEST ENGLEWOOD | Unverified | |
|--------------------|-----------------------|-----------------|--------|--------------------------------------|--------------------|--------------|
| 20-18-428-033-0000 | 1752 W 63RD ST | Owned by City - | RS-3 | 15 WEST ENGLEWOOD | Unverified | |
| 20-18-428-039-0000 | 1736 W 63RD ST | Owned by City - | RS-3 | 15 WEST ENGLEWOOD | Unverified | |
| 20-18-208-003-0000 | 5607 S DAMEN AVE | Owned by City - | B1-1 | 15 WEST ENGLEWOOD | Unverified | |
| 20-18-427-001-0000 | 6201 S HONORE ST | Owned by City - | RS-3 | 15 WEST ENGLEWOOD | Unverified | |
| 20-18-427-040-0000 | 1814 W 63RD ST | Owned by City - | RS-3 | 15 WEST ENGLEWOOD | Unverified | |
| 20-19-223-031-0000 | 6526 S ASHLAND AVE | Owned by City - | C1-2 | 15 WEST ENGLEWOOD | Verified | 7/31/1992 - |
| 20-19-216-036-0000 | 6538 S WINCHESTER AVE | Owned by City - | RS-3 | 15 WEST ENGLEWOOD | Unverified | |
| 20-19-203-007-0000 | 1805 W 63RD ST | Owned by City - | RS-3 | 15 WEST ENGLEWOOD | Unverified | = = |
| 19-13-208-021-0000 | 5600 S MAPLEWOOD AVE | Owned by City - | RS-3 | 15 GAGE PARK | Verified | 6/6/1989 - |
| 20-18-426-041-0000 | 1840 W 63RD ST | Owned by City - | RS-3 | 15 WEST ENGLEWOOD | Verified | 4/24/2001 - |
| 20-07-106-003-0000 | 2245 W 48TH PL | Owned by City - | M2-2 | 15 NEW CITY | Unverified | = = |
| 20-06-403-001-0000 | 4301 S WOOD ST | Owned by City - | RT-4 | 15 NEW CITY | Verified | 10/6/1994 - |
| 20-18-412-037-0000 | 1756 W 61ST ST | Owned by City - | RT-4 | 15 WEST ENGLEWOOD | Unverified | |
| 20-18-414-028-0000 | 6030 S MARSHFIELD AVE | Owned by City - | RS-3 | 15 WEST ENGLEWOOD | Unverified | |
| 20-18-226-029-0000 | 1856 W 59TH ST | Owned by City - | M1-1 | 15 WEST ENGLEWOOD | Unverified | |
| 20-18-404-037-0000 | 5934 S HERMITAGE AVE | Owned by City - | RS-3 | 15 WEST ENGLEWOOD | Unverified | |
| 20-18-208-002-0000 | 5603 S DAMEN AVE | Owned by City - | B1-1 | 15 WEST ENGLEWOOD | Unverified | |
| 20-18-426-038-0000 | 1848 W 63RD ST | Owned by City - | RS-3 | 15 WEST ENGLEWOOD | Unverified | |
| 20-18-427-043-0000 | 1808 W 63RD ST | Owned by City - | RS-3 | 15 WEST ENGLEWOOD | Unverified | _ |
| 20-19-229-002-0000 | 6603 S HERMITAGE AVE | Owned by City - | RS-3 | 15 WEST ENGLEWOOD | Unverified | |
| 20-19-204-015-0000 | 6337 S WOOD ST | Owned by City - | RS-3 | 15 WEST ENGLEWOOD | Unverified | |
| 20-18-426-033-0000 | 6240 S HONORE ST | Owned by City - | RS-3 | 15 WEST ENGLEWOOD | Partially Verified | 12/27/2005 - |
| 20-18-226-002-0000 | 1855 W 58TH ST | Owned by City - | RS-3 | 15 WEST ENGLEWOOD | Verified | 3/5/2012 - |
| 20-19-220-008-0000 | 6525 S WOOD ST | Owned by City - | RS-3 | 15 WEST ENGLEWOOD | Verified | 1/12/1995 - |
| 20-07-203-022-0000 | 4749 S HONORE ST | Owned by City - | RS-3 | 15 NEW CITY | Unverified | |
| 20-06-408-035-0000 | 4424 S WOOD ST | Owned by City - | RS-3 | 15 NEW CITY | Unverified | |
| 20-06-408-037-0000 | 4428 S WOOD ST | Owned by City - | RS-3 | 15 NEW CITY | Unverified | |
| 20-18-413-014-0000 | 6035 S HERMITAGE AVE | Owned by City - | RS-3 | 15 WEST ENGLEWOOD | Partially Verified | 4/9/1999 - |
| 19-12-209-014-0000 | 2512 W 48TH ST | Owned by City - | RM-4.5 | 15 BRIGHTON PARK | Verified | 3/31/1992 - |
| 20-19-206-009-0000 | 1633 W 63RD ST | Owned by City - | RS-3 | 15 WEST ENGLEWOOD | Verified | 1/27/1999 - |
| 19-01-301-012-0000 | 4363 S TROY ST | Owned by City - | RS-3 | 15 BRIGHTON PARK | Verified | 6/30/1980 - |
| 20-18-219-007-0000 | 5719 S HONORE ST | Owned by City - | RS-3 | 15 WEST ENGLEWOOD | Unverified | |
| 20-18-420-011-0000 | 6127 S WOOD ST | Owned by City - | RS-3 | 15 WEST ENGLEWOOD | Unverified | - |
| 20-18-420-011-0000 | 6138 S HERMITAGE AVE | Owned by City - | RS-3 | 15 WEST ENGLEWOOD 15 WEST ENGLEWOOD | Unverified | - |
| 20-18-401-001-0000 | 1925 W 59TH ST | Owned by City - | C1-1 | 15 WEST ENGLEWOOD | Unverified | |
| 20-18-208-005-0000 | 5615 S DAMEN AVE | Owned by City - | B1-1 | 15 WEST ENGLEWOOD | Unverified | - |
| | 5601 S WOLCOTT AVE | | RS-3 | 15 WEST ENGLEWOOD | Unverified | |
| 20-18-210-001-0000 | 5603 S HERMITAGE AVE | Owned by City - | | | | - |
| 20-18-213-002-0000 | | Owned by City - | RS-3 | 15 WEST ENGLEWOOD | Unverified | - |
| 20-18-427-004-0000 | 6209 S HONORE ST | Owned by City - | RS-3 | 15 WEST ENGLEWOOD | Unverified | - |
| 20-18-427-010-0000 | 6225 S HONORE ST | Owned by City - | RS-3 | 15 WEST ENGLEWOOD | Unverified | - |
| 20-18-427-041-0000 | 1812 W 63RD ST | Owned by City - | RS-3 | 15 WEST ENGLEWOOD | Unverified | - |
| 20-19-211-026-0000 | 6408 S WOOD ST | Owned by City - | RS-3 | 15 WEST ENGLEWOOD | Unverified | - |
| 20-19-215-029-0000 | 6422 S ASHLAND AVE | Owned by City - | C1-2 | 15 WEST ENGLEWOOD | Unverified | - |
| 20-18-428-012-0000 | 6235 S WOOD ST | Owned by City - | RS-3 | 15 WEST ENGLEWOOD | Verified | 11/21/2005 - |
| 20-18-415-011-0000 | 6035 S MARSHFIELD AVE | Owned by City - | RS-3 | 15 WEST ENGLEWOOD | Verified | 8/19/2011 - |
| 20-18-425-018-0000 | 6200 S WOLCOTT AVE | Owned by City - | RS-3 | 15 WEST ENGLEWOOD | Unverified | = = |
| 20-18-427-026-0000 | 6220 S WOOD ST | Owned by City - | RS-3 | 15 WEST ENGLEWOOD | Unverified | - |
| 20-18-427-033-0000 | 6238 S WOOD ST | Owned by City - | RS-3 | 15 WEST ENGLEWOOD | Unverified | - |
| 20-19-223-032-0000 | 6528 S ASHLAND AVE | Owned by City - | C1-2 | 15 WEST ENGLEWOOD | Verified | 5/5/2005 - |
| 20-18-425-044-0000 | 6217 S WINCHESTER AVE | Owned by City - | RS-3 | 15 WEST ENGLEWOOD | Verified | 1/20/2017 - |
| 20-18-424-022-0000 | 6226 S WINCHESTER AVE | Owned by City - | RS-3 | 15 WEST ENGLEWOOD | Verified | 9/20/1984 - |
| 20-19-226-021-0000 | 6610 S HONORE ST | Owned by City - | RS-3 | 15 WEST ENGLEWOOD | Verified | 8/5/1986 - |
| 20-19-202-008-0000 | 1839 W 63RD ST | Owned by City - | RS-3 | 15 WEST ENGLEWOOD | Partially Verified | |
| 20-18-425-041-0000 | 1906 W 63RD ST | Owned by City - | RS-3 | 15 WEST ENGLEWOOD | Verified | 10/1/1982 - |
| 20-18-420-043-0000 | 6148 S HERMITAGE AVE | Owned by City - | RS-3 | 15 WEST ENGLEWOOD | Unverified | = = |
| 20-18-420-046-0000 | 6154 S HERMITAGE AVE | Owned by City - | RS-3 | 15 WEST ENGLEWOOD | Unverified | |
| 20-18-404-038-0000 | 5938 S HERMITAGE AVE | Owned by City - | RS-3 | 15 WEST ENGLEWOOD | Unverified | |
| 20-18-428-035-0000 | 1746 W 63RD ST | Owned by City - | RS-3 | 15 WEST ENGLEWOOD | Unverified | _ |
| 20-18-425-004-0000 | 6211 S WINCHESTER AVE | Owned by City - | RS-3 | 15 WEST ENGLEWOOD | Verified | 12/15/1995 - |
| 20-19-203-027-0000 | 6324 S WOOD ST | Owned by City - | RS-3 | 15 WEST ENGLEWOOD | Unverified | |
| 20-18-428-027-0000 | 6234 S HERMITAGE AVE | Owned by City - | RS-3 | 15 WEST ENGLEWOOD | Verified | 3/19/1991 - |
| 20-18-426-045-0000 | 1834 W 63RD ST | Owned by City - | RS-3 | 15 WEST ENGLEWOOD | Verified | 4/15/2005 - |
| 20-18-429-041-0000 | 1706 W 63RD ST | Owned by City - | RS-3 | 15 WEST ENGLEWOOD | Verified | 12/17/1973 - |
| 20-07-106-004-0000 | 2316 W 48TH PL | Owned by City - | M2-2 | 15 NEW CITY | Unverified | |
| 20-06-408-001-0000 | 4401 S HONORE ST | Owned by City - | RT-4 | 15 NEW CITY | Unverified | |
| 20-18-425-040-0000 | 1904 W 63RD ST | Owned by City - | RS-3 | 15 WEST ENGLEWOOD | Verified | 10/1/1982 - |
| 20-18-426-039-0000 | 1846 W 63RD ST | Owned by City - | RS-3 | 15 WEST ENGLEWOOD | Verified | 2/5/2002 - |
| 20-18-428-034-0000 | 1750 W 63RD ST | Owned by City - | RS-3 | 15 WEST ENGLEWOOD | Unverified | - |
| 20-18-430-034-0000 | 1644 W 63RD ST | Owned by City - | RS-3 | 15 WEST ENGLEWOOD | Unverified | - |
| 20-18-425-017-0000 | 6243 S WINCHESTER AVE | Owned by City - | RS-3 | 15 WEST ENGLEWOOD | Unverified | _ |
| 20-18-426-036-0000 | 1852 W 63RD ST | Owned by City - | RS-3 | 15 WEST ENGLEWOOD | Unverified | _ |
| 20-19-204-027-0000 | 6324 S HERMITAGE AVE | Owned by City - | RS-3 | 15 WEST ENGLEWOOD | Verified | 11/21/2005 - |
| 20-18-402-040-0000 | 5942 S HONORE ST | Owned by City - | RS-3 | 15 WEST ENGLEWOOD | Unverified | |
| 20-07-111-019-0000 | 4847 S SEELEY AVE | Owned by City - | RS-3 | 15 NEW CITY | Unverified | - |
| 20-18-110-019-0000 | 5606 S HOYNE AVE | Owned by City - | RS-3 | 15 WEST ENGLEWOOD | Verified | 12/10/2010 - |
| 20-19-206-031-0000 | 6326 S MARSHFIELD AVE | Owned by City - | RS-3 | 15 WEST ENGLEWOOD | Verified | 5/19/1994 - |
| 20-18-429-032-0000 | 6236 S PAULINA ST | Owned by City - | RS-3 | 15 WEST ENGLEWOOD | Verified | 7/13/2010 - |
| 20-18-217-038-0000 | 5750 S WOLCOTT AVE | Owned by City - | RS-3 | 15 WEST ENGLEWOOD | Unverified | |
| 20-18-406-018-0000 | 5933 S PAULINA ST | Owned by City - | RS-3 | 15 WEST ENGLEWOOD | Unverified | - |
| 20-18-229-010-0000 | 5502 S PAULINA ST | Owned by City - | RT-4 | 15 WEST ENGLEWOOD | Unverified | - |
| 20-18-403-033-0000 | 5930 S WOOD ST | Owned by City - | RS-3 | 15 WEST ENGLEWOOD | Unverified | - |
| 20-18-424-032-0000 | 1948 W 63RD ST | Owned by City - | RS-3 | 15 WEST ENGLEWOOD | Unverified | - |
| 20-18-427-038-0000 | 1818 W 63RD ST | Owned by City - | RS-3 | 15 WEST ENGLEWOOD | Unverified | - |
| 20-18-427-039-0000 | 1816 W 63RD ST | Owned by City - | RS-3 | 15 WEST ENGLEWOOD | Unverified | - |
| 20-19-218-011-0000 | 6533 S WOLCOTT AVE | Owned by City - | RS-3 | 15 WEST ENGLEWOOD | Unverified | - |
| 19-01-419-032-0000 | 4526 S ROCKWELL ST | Owned by City - | RS-3 | 15 BRIGHTON PARK | Verified | 9/15/1995 - |
| 20-19-200-020-0000 | 6353 S DAMEN AVE | Owned by City - | RS-3 | 15 WEST ENGLEWOOD | Verified | 7/27/2010 - |
| 20-19-227-011-0000 | 6633 S HONORE ST | Owned by City - | RS-3 | 15 WEST ENGLEWOOD | Verified | 4/25/2002 - |
| 20-19-208-048-0000 | 1949 W 64TH ST | Owned by City - | RS-3 | 15 WEST ENGLEWOOD | Verified | 8/17/2007 - |
| 20-18-409-012-0000 | 6029 S WINCHESTER AVE | Owned by City - | RS-3 | 15 WEST ENGLEWOOD | Verified | 7/24/1978 - |
| 20-18-411-015-0000 | 6037 S HONORE ST | Owned by City - | RS-3 | 15 WEST ENGLEWOOD | Unverified | |
| 20-18-418-018-0000 | 6141 S WOLCOTT AVE | Owned by City - | RS-3 | 15 WEST ENGLEWOOD | Unverified | _ |
| 20-18-430-035-0000 | 1638 W 63RD ST | Owned by City - | RS-3 | 15 WEST ENGLEWOOD | Unverified | _ |
| 20-18-427-042-0000 | 1810 W 63RD ST | Owned by City - | RS-3 | 15 WEST ENGLEWOOD | Unverified | _ |
| 20-19-201-010-0000 | 1901 W 63RD ST | Owned by City - | RS-3 | 15 WEST ENGLEWOOD | Verified | 2/26/2002 - |
| 20-19-218-015-0000 | 6545 S WOLCOTT AVE | Owned by City - | RS-3 | 15 WEST ENGLEWOOD | Unverified | |
| 20-19-202-019-0000 | 6339 S WOLCOTT AVE | Owned by City - | RS-3 | 15 WEST ENGLEWOOD | Unverified | _ |
| 20-18-409-014-0000 | 6033 S WINCHESTER AVE | Owned by City - | RS-3 | 15 WEST ENGLEWOOD | Partially Verified | _ |
| 20-18-414-035-0000 | 1654 W 61ST ST | Owned by City - | RS-3 | 15 WEST ENGLEWOOD | Partially Verified | _ |
| 20-18-424-028-0000 | 6242 S WINCHESTER AVE | Owned by City - | RS-3 | 15 WEST ENGLEWOOD | Partially Verified | - |
| | | .,, | - | | , | |
| | | | | | | |

| 20-19-202-035-0000 | 6346 S HONORE ST | Owned by City | - | RS-3 | 15 WEST ENGLEWOOD | Unverified | - | - |
|-----------------------------------------------------------------------------------------------------------------------------------------------------------------------------------------------|------------------------------------------------------------------------------------------------------------------------------------------------------------------------------------------------------------------------------------------|-----------------------------------------------------------------------------------------------------------------------------------------------------------------------------------------------------------------------------------------------|---------------------------------|--------------------------------------------------------------------------------------|-------------------------------------------------------------------------------------------------------------------------------------------------------------------------------------------------------------------------------------------------------------|--------------------------------------------------------------------------------------------------------------------------------------------------------|---------------------------------------|---|
| 20-18-112-019-0000 | 5604 S DAMEN AVE | Owned by City | - | RS-3 | 15 WEST ENGLEWOOD | Unverified | - | - |
| 20-18-212-034-0000 | 5628 S HERMITAGE AVE | Owned by City | - | RS-3 | 15 WEST ENGLEWOOD | Unverified | - | - |
| 20-18-425-029-0000 | 6228 S WOLCOTT AVE | | - | RS-3 | 15 WEST ENGLEWOOD | Unverified | - | - |
| 20-19-208-036-0000 | 6436 S WINCHESTER AVE | | _ | RS-3 | 15 WEST ENGLEWOOD | Unverified | _ | _ |
| 20-18-428-026-0000 | 6232 S HERMITAGE AVE | | _ | RS-3 | 15 WEST ENGLEWOOD | Unverified | | |
| | | | - | | | | - | - |
| 20-19-218-007-0000 | 6519 S WOLCOTT AVE | Owned by City | - | RS-3 | 15 WEST ENGLEWOOD | Unverified | - | - |
| 20-19-222-015-0000 | 6543 S PAULINA ST | Owned by City | - | RS-3 | 15 WEST ENGLEWOOD | Unverified | - | - |
| 20-18-213-014-0000 | 5631 S HERMITAGE AVE | Owned by City | - | RS-3 | 15 WEST ENGLEWOOD | Partially Verified | - | - |
| 20-19-201-012-0000 | 6319 S WINCHESTER AVE | Owned by City | - | RS-3 | 15 WEST ENGLEWOOD | Unverified | - | - |
| 20-18-212-015-0000 | 5639 S WOOD ST | Owned by City | - | RS-3 | 15 WEST ENGLEWOOD | Unverified | - | - |
| 20-19-206-038-0000 | 6344 S MARSHFIELD AVE | Owned by City | - | RS-3 | 15 WEST ENGLEWOOD | Unverified | - | - |
| 20-18-418-038-0000 | 6134 S HONORE ST | Owned by City | - | RS-3 | 15 WEST ENGLEWOOD | Partially Verified | - | _ |
| 20-18-427-013-0000 | 6233 S HONORE ST | | _ | RS-3 | 15 WEST ENGLEWOOD | Unverified | _ | _ |
| 20-19-202-002-0000 | 1855 W 63RD ST | Owned by City | _ | RS-3 | 15 WEST ENGLEWOOD | Unverified | _ | _ |
| 20-19-212-016-0000 | | | | | | Unverified | | |
| | 6449 S WOOD ST | Owned by City | - | RS-3 | 15 WEST ENGLEWOOD | | - | - |
| 20-18-411-012-0000 | 6031 S HONORE ST | Owned by City | - | RS-3 | 15 WEST ENGLEWOOD | Unverified | - | - |
| 20-18-411-009-0000 | 6023 S HONORE ST | | - | RS-3 | 15 WEST ENGLEWOOD | Partially Verified | - | - |
| 20-18-424-033-0000 | 1946 W 63RD ST | Owned by City | - | RS-3 | 15 WEST ENGLEWOOD | Partially Verified | - | - |
| 20-18-419-026-0000 | 6108 S WOOD ST | Owned by City | - | RS-3 | 15 WEST ENGLEWOOD | Unverified | - | - |
| 20-19-206-003-0000 | 1649 W 63RD ST | Owned by City | - | RS-3 | 15 WEST ENGLEWOOD | Partially Verified | - | - |
| 20-19-221-013-0000 | 6539 S HERMITAGE AVE | Owned by City | - | RS-3 | 15 WEST ENGLEWOOD | Unverified | - | - |
| 20-18-112-021-0000 | 5610 S DAMEN AVE | Owned by City | - | RS-3 | 15 WEST ENGLEWOOD | Unverified | - | _ |
| 20-18-420-044-0000 | 6150 S HERMITAGE AVE | Owned by City | _ | RS-3 | 15 WEST ENGLEWOOD | Partially Verified | - | |
| 20-18-112-031-0000 | 5636 S DAMEN AVE | Owned by City | _ | RS-3 | 15 WEST ENGLEWOOD | Unverified | _ | _ |
| 20-18-405-020-0000 | 5941 S HERMITAGE AVE | Owned by City | | RS-3 | 15 WEST ENGLEWOOD | Unverified | | |
| | | | - | | | | - | - |
| 20-18-410-027-0000 | 6008 S HONORE ST | | - | RS-3 | 15 WEST ENGLEWOOD | Partially Verified | - | - |
| 20-19-209-004-0000 | 6409 S WINCHESTER AVE | Owned by City | - | RS-3 | 15 WEST ENGLEWOOD | Partially Verified | - | - |
| 20-18-221-017-0000 | 5741 S HERMITAGE AVE | Owned by City | - | RS-3 | 15 WEST ENGLEWOOD | Partially Verified | - | - |
| 20-18-429-004-0000 | 6209 S HERMITAGE AVE | Owned by City | - | RS-3 | 15 WEST ENGLEWOOD | Unverified | - | - |
| 20-18-404-012-0000 | 5919 S WOOD ST | Owned by City | - | RS-3 | 15 WEST ENGLEWOOD | Unverified | - | - |
| 20-18-430-029-0000 | 6234 S MARSHFIELD AVE | Owned by City | - | RS-3 | 15 WEST ENGLEWOOD | Partially Verified | - | - |
| 20-18-200-012-0000 | 5529 S DAMEN AVE | Owned by City | - | B1-1 | 15 WEST ENGLEWOOD | Partially Verified | - | _ |
| 20-18-217-024-0000 | 5710 S WOLCOTT AVE | | _ | RS-3 | 15 WEST ENGLEWOOD | Unverified | _ | _ |
| 20-19-206-006-0000 | | | _ | RS-3 | 15 WEST ENGLEWOOD | Unverified | | |
| | 1645 W 63RD ST | | - | | 15 WEST ENGLEWOOD | | - | - |
| 20-19-202-001-0000 | 1857 W 63RD ST | Owned by City | - | RS-3 | | Unverified | - | - |
| 20-18-419-037-0000 | 6136 S WOOD ST | Owned by City | - | RS-3 | 15 WEST ENGLEWOOD | Unverified | - | - |
| 20-18-116-035-0000 | 5754 S HOYNE AVE | Owned by City | - | RS-3 | 15 WEST ENGLEWOOD | Unverified | - | - |
| 20-18-403-007-0000 | 1811 W 59TH ST | Owned by City | - | RS-3 | 15 WEST ENGLEWOOD | Unverified | - | - |
| 20-19-227-020-0000 | 6600 S WOOD ST | Owned by City | - | RS-3 | 15 WEST ENGLEWOOD | Partially Verified | - | - |
| 20-19-201-033-0000 | 6340 S WOLCOTT AVE | Owned by City | - | RS-3 | 15 WEST ENGLEWOOD | Unverified | - | - |
| 20-19-203-002-0000 | 1819 W 63RD ST | Owned by City | - | RS-3 | 15 WEST ENGLEWOOD | Unverified | - | - |
| 20-19-202-005-0000 | 1845 W 63RD ST | | _ | RS-3 | 15 WEST ENGLEWOOD | Unverified | = | _ |
| 20-19-204-031-0000 | 6332 S HERMITAGE AVE | Owned by City | _ | RS-3 | 15 WEST ENGLEWOOD | Partially Verified | _ | _ |
| 20-18-229-011-0000 | 5804 S PAULINA ST | | | RS-3 | 15 WEST ENGLEWOOD | Unverified | | |
| | | Owned by City | - | | | | - | - |
| 20-19-202-004-0000 | 1849 W 63RD ST | Owned by City | - | RS-3 | 15 WEST ENGLEWOOD | Unverified | - | - |
| 20-18-418-002-0000 | 6103 S WOLCOTT AVE | | - | RS-3 | 15 WEST ENGLEWOOD | Partially Verified | - | - |
| 20-18-422-004-0000 | 6109 S PAULINA ST | Owned by City | - | RS-3 | 15 WEST ENGLEWOOD | Partially Verified | - | - |
| 20-19-204-012-0000 | 6331 S WOOD ST | Owned by City | - | RS-3 | 15 WEST ENGLEWOOD | Unverified | - | - |
| 20-18-427-006-0000 | 6213 S HONORE ST | Owned by City | - | RS-3 | 15 WEST ENGLEWOOD | Partially Verified | - | - |
| 20-19-212-026-0000 | 6418 S HERMITAGE AVE | Owned by City | - | RS-3 | 15 WEST ENGLEWOOD | Partially Verified | - | - |
| 20-19-223-033-0000 | 6532 S ASHLAND AVE | Owned by City | _ | C1-2 | 15 WEST ENGLEWOOD | Partially Verified | = | _ |
| 20-18-404-001-0000 | 1757 W 59TH ST | Owned by City | _ | RS-3 | 15 WEST ENGLEWOOD | Unverified | _ | _ |
| 20-18-411-014-0000 | 6035 S HONORE ST | | _ | RS-3 | 15 WEST ENGLEWOOD | Unverified | | |
| | | | - | RS-3 | | | - | - |
| 20-18-428-036-0000 | 1744 W 63RD ST | Owned by City | - | | 15 WEST ENGLEWOOD | Partially Verified | - | - |
| 20-19-206-023-0000 | 6349 S PAULINA ST | | - | RS-3 | 15 WEST ENGLEWOOD | Partially Verified | - | - |
| 20-18-426-015-0000 | 6239 S WOLCOTT AVE | Owned by City | - | RS-3 | 15 WEST ENGLEWOOD | Unverified | - | - |
| 20-18-422-011-0000 | 6129 S PAULINA ST | Owned by City | - | RS-3 | 15 WEST ENGLEWOOD | Unverified | - | - |
| 20-18-412-006-0000 | 6015 S WOOD ST | Owned by City | - | RS-3 | 15 WEST ENGLEWOOD | Unverified | - | - |
| 20-18-428-030-0000 | 6240 S HERMITAGE AVE | Owned by City | - | RS-3 | 15 WEST ENGLEWOOD | Unverified | - | - |
| 20-19-211-024-0000 | 6404 S WOOD ST | Owned by City | - | RS-3 | 15 WEST ENGLEWOOD | Unverified | - | _ |
| 20-19-227-004-0000 | 6613 S HONORE ST | Owned by City | _ | RS-3 | 15 WEST ENGLEWOOD | Unverified | = | _ |
| 20-18-430-021-0000 | 6224 S MARSHFIELD AVE | Owned by City | _ | RS-3 | 15 WEST ENGLEWOOD | Partially Verified | _ | _ |
| | | | | RS-3 | 15 WEST ENGLEWOOD | | | |
| 20-19-205-012-0000 | 6323 S HERMITAGE AVE | Owned by City | - | | | Partially Verified | - | - |
| 20-18-412-036-0000 | 6042 S HERMITAGE AVE | Owned by City | - | RS-3 | 15 WEST ENGLEWOOD | Partially Verified | - | - |
| 20-18-429-036-0000 | 1724 W 63RD ST | Owned by City | - | RS-3 | 15 WEST ENGLEWOOD | Partially Verified | - | - |
| 20-18-419-012-0000 | 6129 S HONORE ST | Owned by City | - | RS-3 | 15 WEST ENGLEWOOD | Unverified | - | - |
| 20-19-211-035-0000 | 6432 S WOOD ST | Owned by City | - | RS-3 | 15 WEST ENGLEWOOD | Unverified | - | - |
| 20-18-405-008-0000 | 1707 W 59TH ST | Owned by City | - | RS-3 | 15 WEST ENGLEWOOD | Partially Verified | - | - |
| 20-18-404-028-0000 | 5957 S WOOD ST | Owned by City | - | RS-3 | 15 WEST ENGLEWOOD | Unverified | - | - |
| 20-19-231-034-0000 | 6600 S ASHLAND AVE | Owned by City | - | C1-2 | 15 WEST ENGLEWOOD | Unverified | - | _ |
| 20-19-202-003-0000 | 1851 W 63RD ST | | - | RS-3 | 15 WEST ENGLEWOOD | Unverified | - | _ |
| 20-07-304-043-0000 | 2326 W 52ND ST | Owned by City | _ | C1-2 | 15 GAGE PARK | Unverified | - | _ |
| 20-18-221-028-0000 | 5708 S PAULINA ST | Owned by City | _ | RS-3 | 15 WEST ENGLEWOOD | Partially Verified | _ | _ |
| | | | | | | | | |
| 20-19-217-029-0000 | 6522 S WOLCOTT AVE | Owned by City | - | RS-3 | 15 WEST ENGLEWOOD | Unverified | - | - |
| 20-18-423-009-0000 | 6123 S MARSHFIELD AVE | Owned by City | - | RS-3 | 15 WEST ENGLEWOOD | Unverified | - | - |
| 20-07-117-033-0000 | 4936 S SEELEY AVE | | - | RS-3 | 15 NEW CITY | Unverified | - | - |
| 20-18-420-004-0000 | 6109 S WOOD ST | Owned by City | - | RS-3 | 15 WEST ENGLEWOOD | Unverified | - | - |
| 20-19-203-032-0000 | 6336 S WOOD ST | Owned by City | - | RS-3 | 15 WEST ENGLEWOOD | Partially Verified | - | - |
| 20-18-106-037-0000 | 2013 W GARFIELD BLVD | Owned by City | - | B3-2 | 15 WEST ENGLEWOOD | Unverified | - | - |
| 20-18-407-013-0000 | 5937 S MARSHFIELD AVE | Owned by City | - | RS-3 | 15 WEST ENGLEWOOD | Partially Verified | - | _ |
| 20-19-231-001-0000 | 6601 S MARSHFIELD AVE | Owned by City | _ | RS-3 | 15 WEST ENGLEWOOD | Unverified | _ | _ |
| 20-18-208-019-0000 | | | | B1-1 | 15 WEST ENGLEWOOD | Unverified | | _ |
| | 5655 S DAMEN AVE | Owned by City | | | 15 WEST ENGLEWOOD 15 WEST ENGLEWOOD | Unverified | | - |
| 20-18-112-017-0000 | 5600 S DAMEN AVE | Owned by City | - | RS-3 | | | - | - |
| 20-19-229-032-0000 | 6634 S PAULINA ST | | - | RS-3 | 15 WEST ENGLEWOOD | Unverified | - | - |
| 20-18-411-013-0000 | | Owned by City | - | RS-3 | 15 WEST ENGLEWOOD | Unverified | - | - |
| 20-19-203-003-0000 | 6033 S HONORE ST | | - | RS-3 | 15 WEST ENGLEWOOD | Unverified | - | - |
| | 1817 W 63RD ST | Owned by City | | RS-3 | | Partially Verified | - | _ |
| 20-18-212-030-0000 | | Owned by City Owned by City | - | N3-3 | 15 WEST ENGLEWOOD | | | |
| 20-18-212-030-0000 20-19-215-023-0000 | 1817 W 63RD ST | | - | C1-2 | 15 WEST ENGLEWOOD 15 WEST ENGLEWOOD | Partially Verified | - | - |
| 20-19-215-023-0000 | 1817 W 63RD ST 5620 S HERMITAGE AVE 6402 S ASHLAND AVE | Owned by City Owned by City | - | C1-2 | 15 WEST ENGLEWOOD | | - | - |
| 20-19-215-023-0000 20-19-211-036-0000 | 1817 W 63RD ST 5620 S HERMITAGE AVE 6402 S ASHLAND AVE 6434 S WOOD ST | Owned by City Owned by City Owned by City | - | C1-2 RS-3 | 15 WEST ENGLEWOOD 15 WEST ENGLEWOOD | Unverified | - | - |
| 20-19-215-023-0000 20-19-211-036-0000 20-19-231-025-0000 | 1817 W 63RD ST 5620 S HERMITAGE AVE 6402 S ASHLAND AVE 6434 S WOOD ST 6610 S ASHLAND AVE | Owned by City Owned by City Owned by City Owned by City | - - - | C1-2 RS-3 C1-2 | 15 WEST ENGLEWOOD 15 WEST ENGLEWOOD 15 WEST ENGLEWOOD | Unverified Unverified | - - - | - |
| 20-19-215-023-0000 20-19-211-036-0000 20-19-231-025-0000 20-19-415-040-0000 | 1817 W 63RD ST 5620 S HERMITAGE AVE 6402 S ASHLAND AVE 6434 S WOOD ST 6610 S ASHLAND AVE 6444 S ASHLAND AVE | Owned by City Owned by City Owned by City Owned by City Owned by City | - - - | C1-2 RS-3 C1-2 C1-2 | 15 WEST ENGLEWOOD 15 WEST ENGLEWOOD 15 WEST ENGLEWOOD 15 WEST ENGLEWOOD | Unverified Unverified Partially Verified | - | |
| 20-19-215-023-0000 20-19-211-036-0000 20-19-231-025-0000 20-19-415-040-0000 20-18-217-034-0000 | 1817 W 63RD ST 5620 S HERMITAGE AVE 6402 S ASHLAND AVE 6434 S WOOD ST 6610 S ASHLAND AVE 6444 S ASHLAND AVE 5738 S WOLCOTT AVE | Owned by City Owned by City Owned by City Owned by City Owned by City Owned by City | - - - - | C1-2 RS-3 C1-2 C1-2 RS-3 | 15 WEST ENGLEWOOD | Unverified Unverified Partially Verified Unverified | - - - - | - |
| 20-19-215-023-0000 20-19-211-036-0000 20-19-231-025-0000 20-19-415-040-0000 20-18-217-034-0000 20-18-413-040-0000 | 1817 W 63RD ST 5620 S HERMITAGE AVE 6402 S ASHLAND AVE 6434 S WOOD ST 6610 S ASHLAND AVE 6444 S ASHLAND AVE 5738 S WOLCOTT AVE 1716 W 61ST ST | Owned by City | - - - - | C1-2 RS-3 C1-2 C1-2 RS-3 RS-3 | 15 WEST ENGLEWOOD | Unverified Unverified Partially Verified Unverified Unverified | | |
| 20-19-215-023-0000 20-19-211-036-0000 20-19-210-025-0000 20-19-415-040-0000 20-18-217-034-0000 20-18-413-040-0000 20-19-226-031-0000 | 1817 W 63RD ST 5620 S HERMITAGE AVE 6402 S ASHLAND AVE 6434 S WOOD ST 6610 S ASHLAND AVE 6444 S ASHLAND AVE 6444 S ASHLAND AVE 5738 S WOLCOTT AVE 1716 W 61ST ST 6640 S HONORE ST | Owned by City Owned by City | - - - - - | C1-2 RS-3 C1-2 C1-2 RS-3 RS-3 | 15 WEST ENGLEWOOD | Unverified Unverified Partially Verified Unverified Unverified Unverified | | |
| 20-19-215-023-0000 20-19-211-036-0000 20-19-231-025-0000 20-19-415-040-0000 20-18-217-034-0000 20-18-413-040-0000 20-18-419-008-0000 | 1817 W 63RD ST 5620 S HERMITAGE AVE 6402 S ASHLAND AVE 6434 S WOOD ST 6610 S ASHLAND AVE 6444 S ASHLAND AVE 5738 S WOLCOTT AVE 1716 W 61ST ST 6640 S HONORE ST 6119 S HONORE ST | Owned by City | - - - - - - | C1-2 RS-3 C1-2 C1-2 RS-3 RS-3 RS-3 RS-3 | 15 WEST ENGLEWOOD | Unverified Unverified Partially Verified Unverified Unverified Unverified Partially Verified | · · · · · · · · · · · · · · · · · · · | |
| 20-19-215-023-0000 20-19-211-036-0000 20-19-210-025-0000 20-19-415-040-0000 20-18-217-034-0000 20-18-413-040-0000 20-19-226-031-0000 | 1817 W 63RD ST 5620 S HERMITAGE AVE 6402 S ASHLAND AVE 6434 S WOOD ST 6610 S ASHLAND AVE 6444 S ASHLAND AVE 6444 S ASHLAND AVE 5738 S WOLCOTT AVE 1716 W 61ST ST 6640 S HONORE ST | Owned by City | - - - - - - - | C1-2 RS-3 C1-2 C1-2 RS-3 RS-3 | 15 WEST ENGLEWOOD | Unverified Unverified Partially Verified Unverified Unverified Unverified | | |
| 20-19-215-023-0000 20-19-211-036-0000 20-19-231-025-0000 20-19-415-040-0000 20-18-217-034-0000 20-18-413-040-0000 20-18-419-008-0000 20-18-419-008-0000 | 1817 W 63RD ST 5620 S HERMITAGE AVE 6402 S ASHLAND AVE 6434 S WOOD ST 6610 S ASHLAND AVE 6444 S ASHLAND AVE 5738 S WOLCOTT AVE 1716 W 61ST ST 6640 S HONORE ST 6119 S HONORE ST | Owned by City | - - - | C1-2 RS-3 C1-2 C1-2 RS-3 RS-3 RS-3 RS-3 | 15 WEST ENGLEWOOD | Unverified Unverified Partially Verified Unverified Unverified Unverified Partially Verified | | |
| 20-19-215-023-0000 20-19-211-036-0000 20-19-231-025-0000 20-19-415-040-0000 20-18-217-034-0000 20-18-413-040-0000 20-19-226-031-0000 20-19-203-006-0000 | 1817 W 63RD ST 5620 S HERMITAGE AVE 6402 S ASHLAND AVE 6434 S WOOD ST 6610 S ASHLAND AVE 6444 S ASHLAND AVE 5738 S WOLCOTT AVE 1716 W 61ST ST 6640 S HONORE ST 6119 S HONORE ST 1809 W 63RD ST | Owned by City Owned by City | - - - | C1-2 RS-3 C1-2 C1-2 RS-3 RS-3 RS-3 RS-3 RS-3 | 15 WEST ENGLEWOOD | Unverified Unverified Partially Verified Unverified Unverified Unverified Partially Verified Unverified | | |
| 20-19-215-023-0000 20-19-211-035-0000 20-19-211-025-0000 20-19-415-040-0000 20-18-217-034-0000 20-18-213-040-0000 20-19-226-031-0000 20-19-203-006-0000 20-19-203-006-0000 20-19-204-030-0000 | 1817 W 63RD ST 5620 S HERMITAGE AVE 6402 S ASHLAND AVE 6434 S WOOD ST 6610 S ASHLAND AVE 6444 S ASHLAND AVE 6444 S ASHLAND AVE 5738 S WOLCOTT AVE 1716 W 61ST ST 6640 S HONORE ST 6119 S HONORE ST 6119 S HONORE ST 6330 S HERMITAGE AVE | Owned by City | - - - | C1-2 RS-3 C1-2 C1-2 RS-3 RS-3 RS-3 RS-3 RS-3 RS-3 | 15 WEST ENGLEWOOD | Unverified Unverified Partially Verified Unverified Unverified Partially Verified Unverified Unverified Unverified Unverified | | |
| 20-19-215-023-0000 20-19-211-035-0000 20-19-231-025-0000 20-19-415-040-0000 20-18-217-034-0000 20-18-413-040-0000 20-18-419-008-0000 20-19-203-006-0000 20-19-203-006-0000 20-19-204-0000 | 1817 W 63RD ST 5620 S HERMITAGE AVE 6402 S ASHLAND AVE 6434 S WOOD ST 6610 S ASHLAND AVE 6434 S ASHLAND AVE 6444 S ASHLAND AVE 5738 S WOLCOTT AVE 1716 W 61ST ST 6640 S HONORE ST 1809 W 63RD ST 6330 S HERMITAGE AVE 1947 W 63RD ST | Owned by City | - - - | C1-2 RS-3 C1-2 C1-2 RS-3 RS-3 RS-3 RS-3 RS-3 RS-3 RS-3 | 15 WEST ENGLEWOOD | Unverified Unverified Partially Verified Unverified | | |

| 20-18-413-036-0000 | 6042 S PAULINA ST | Owned by City | - | RS-3 | 15 WEST ENGLEWOOD | Unverified | - | - |
|--------------------------------------------------------------------------------------------------------------------------------------------------------------------------------------------------------------------------------------------------------------------------------------------------------------------------------------------------------------------------------------------------------------------------------------------------------------------------------------------------|--------------------------------------------------------------------------------------------------------------------------------------------------------------------------------------------------------------------------------------------------------------------------------------------------------------------------------------------------------------------------------------------------------------------------------------------------------------------------------------------------------------------------------------------------------------------------------------------------------------|---------------------------------------------------------------------------------------------------------------------------------------------------------------------------------------------------------------------------------------------------------------------------------------------------------------------------------------------------------------------------------------------------------------------------------------------------------------------------------------------------------------------------------------------------------------------------------------------------------------------------------------------------------------------|--------------------------------------|--------------------------------------------------------------|-------------------------------------------------------------------------------------------------------------------------------------------------------------------------------------------------------------------------------------------------------------------------------------------------------------------------------------------------------------------------------------------------------------------------------------------------------------------------------------------------------------------------------------------------------------------------------------------------------------------------------------------------------------------------------------------|----------------------------------------------------------------------------------------------------------------------------------------------------------------------------------------------------------------------------------------------------------------------------------------------------------------------------------------------------------------------------------------------------------------------------------------------------------------------|-----------------------|---|
| 20-18-403-037-0000 | 5938 S WOOD ST | Owned by City | - | RS-3 | 15 WEST ENGLEWOOD | Unverified | - | - |
| 20-18-427-025-0000 | 6216 S WOOD ST | Owned by City | - | RS-3 | 15 WEST ENGLEWOOD | Unverified | - | - |
| 20-18-426-046-0000 | 6216 S HONORE ST | Owned by City | - | RS-3 | 15 WEST ENGLEWOOD | Unverified | - | _ |
| 20-18-419-038-0000 | 6138 S WOOD ST | Owned by City | | RS-3 | 15 WEST ENGLEWOOD | Unverified | _ | _ |
| 20-18-403-023-0000 | 5958 S HONORE ST | | _ | RS-3 | 15 WEST ENGLEWOOD | | | |
| | | Owned by City | - | | | Partially Verified | - | - |
| 20-19-203-030-0000 | 6332 S WOOD ST | Owned by City | - | RS-3 | 15 WEST ENGLEWOOD | Unverified | - | - |
| 20-18-404-017-0000 | 5915 S WOOD ST | Owned by City | - | RS-3 | 15 WEST ENGLEWOOD | Partially Verified | - | - |
| 20-18-404-025-0000 | 5957 S WOOD ST | Owned by City | - | RS-3 | 15 WEST ENGLEWOOD | Partially Verified | - | - |
| 20-18-427-024-0000 | 6214 S WOOD ST | Owned by City | - | RS-3 | 15 WEST ENGLEWOOD | Unverified | - | - |
| 20-19-206-048-0000 | 6321 S PAULINA ST | Owned by City | - | RS-3 | 15 WEST ENGLEWOOD | Partially Verified | - | - |
| 20-18-410-012-0000 | 6029 S WOLCOTT AVE | Owned by City | - | RS-3 | 15 WEST ENGLEWOOD | Unverified | - | - |
| 20-18-409-031-0000 | 6016 S WOLCOTT AVE | Owned by City | - | RS-3 | 15 WEST ENGLEWOOD | Unverified | - | _ |
| 20-19-202-006-0000 | 1843 W 63RD ST | Owned by City | _ | RS-3 | 15 WEST ENGLEWOOD | Unverified | _ | _ |
| 20-18-225-036-0000 | 1900 W 59TH ST | Owned by City | _ | M1-1 | 15 WEST ENGLEWOOD | Partially Verified | _ | _ |
| | | | | | | | | |
| 20-18-404-027-0000 | 5955 S WOOD ST | Owned by City | - | RS-3 | 15 WEST ENGLEWOOD | Unverified | - | - |
| 20-19-225-005-0000 | 6611 S WINCHESTER AVE | Owned by City | - | RS-3 | 15 WEST ENGLEWOOD | Partially Verified | - | - |
| 20-18-428-023-0000 | 6222 S HERMITAGE AVE | Owned by City | - | RS-3 | 15 WEST ENGLEWOOD | Unverified | - | - |
| 20-18-405-007-0000 | 1709 W 59TH ST | Owned by City | - | RS-3 | 15 WEST ENGLEWOOD | Partially Verified | - | - |
| 20-19-215-018-0000 | 6443 S MARSHFIELD AVE | Owned by City | - | RS-3 | 15 WEST ENGLEWOOD | Unverified | - | - |
| 20-18-111-039-0000 | 5658 S SEELEY AVE | Owned by City | - | RS-3 | 15 WEST ENGLEWOOD | Unverified | - | - |
| 20-19-223-044-0000 | 6550 S ASHLAND AVE | Owned by City | - | C1-2 | 15 WEST ENGLEWOOD | Unverified | - | - |
| 20-19-212-014-0000 | 6441 S WOOD ST | Owned by City | | RS-3 | 15 WEST ENGLEWOOD | Unverified | _ | _ |
| 20-18-112-022-0000 | 5612 S DAMEN AVE | Owned by City | _ | RS-3 | 15 WEST ENGLEWOOD | Unverified | _ | _ |
| | | | | | | | | |
| 20-19-203-029-0000 | 6328 S WOOD ST | Owned by City | - | RS-3 | 15 WEST ENGLEWOOD | Unverified | - | - |
| 20-18-403-036-0000 | 5936 S WOOD ST | Owned by City | - | RS-3 | 15 WEST ENGLEWOOD | Unverified | - | - |
| 20-18-427-023-0000 | 6212 S WOOD ST | Owned by City | - | RS-3 | 15 WEST ENGLEWOOD | Unverified | - | - |
| 20-18-420-047-0000 | 6156 S HERMITAGE AVE | Owned by City | - | RS-3 | 15 WEST ENGLEWOOD | Unverified | - | - |
| 20-19-203-023-0000 | 6314 S WOOD ST | Owned by City | - | RS-3 | 15 WEST ENGLEWOOD | Unverified | - | - |
| 20-18-413-039-0000 | 1718 W 61ST ST | Owned by City | - | RS-3 | 15 WEST ENGLEWOOD | Partially Verified | - | _ |
| 20-19-200-011-0000 | 6327 S DAMEN AVE | Owned by City | | RS-3 | 15 WEST ENGLEWOOD | Unverified | _ | _ |
| 20-19-225-007-0000 | 6617 S WINCHESTER AVE | Owned by City | _ | RS-3 | 15 WEST ENGLEWOOD | Partially Verified | _ | |
| | | | - | | | | - | - |
| 20-18-227-002-0000 | 1823 W 58TH ST | Owned by City | - | RS-3 | 15 WEST ENGLEWOOD | Unverified | - | - |
| 20-18-422-016-0000 | 6141 S PAULINA ST | Owned by City | - | RS-3 | 15 WEST ENGLEWOOD | Unverified | - | - |
| 20-19-206-013-0000 | 6325 S PAULINA ST | Owned by City | - | RS-3 | 15 WEST ENGLEWOOD | Unverified | - | - |
| 20-18-116-022-0000 | 5714 S HOYNE AVE | Owned by City | - | RS-3 | 15 WEST ENGLEWOOD | Unverified | - | - |
| 20-19-206-026-0000 | 6359 S PAULINA ST | Owned by City | - | RS-3 | 15 WEST ENGLEWOOD | Partially Verified | - | _ |
| 20-19-229-029-0000 | 6624 S PAULINA ST | Owned by City | | RS-3 | 15 WEST ENGLEWOOD | Unverified | _ | _ |
| 20-18-229-003-0000 | 5809 S HERMITAGE AVE | | _ | RS-3 | 15 WEST ENGLEWOOD | Unverified | | |
| | | Owned by City | - | | | | - | - |
| 20-18-200-010-0000 | 5525 S DAMEN AVE | Owned by City | - | B1-1 | 15 WEST ENGLEWOOD | Unverified | - | - |
| 20-18-404-011-0000 | 5729 S WOOD ST | Owned by City | - | RM-5 | 15 WEST ENGLEWOOD | Partially Verified | - | - |
| 20-18-221-026-0000 | 5702 S PAULINA ST | Owned by City | - | RS-3 | 15 WEST ENGLEWOOD | Unverified | - | - |
| 20-18-425-026-0000 | 6222 S WOLCOTT AVE | Owned by City | - | RS-3 | 15 WEST ENGLEWOOD | Unverified | = | - |
| 20-18-428-032-0000 | 1754 W 63RD ST | Owned by City | - | RS-3 | 15 WEST ENGLEWOOD | Partially Verified | - | _ |
| 20-18-426-016-0000 | 6241 S WOLCOTT AVE | Owned by City | | RS-3 | 15 WEST ENGLEWOOD | Partially Verified | _ | _ |
| 20-18-422-020-0000 | 6151 S PAULINA ST | Owned by City | _ | RS-3 | 15 WEST ENGLEWOOD | Unverified | _ | _ |
| | | Owned by City | _ | RS-3 | 15 WEST ENGLEWOOD | Unverified | | |
| 20-18-111-013-0000 20-18-404-013-0000 | 5637 S HOYNE AVE 5921 S WOOD ST | | - | RS-3 | 15 WEST ENGLEWOOD | Unverified | - | - |
| 20-19-206-033-0000 | | Owned by City | - | RS-3 | | Unverified | - | - |
| | 6330 S MARSHFIELD AVE | Owned by City | - | | 15 WEST ENGLEWOOD | | - | - |
| 20-18-429-039-0000 | 1710 W 63RD ST | Owned by City | - | RS-3 | 15 WEST ENGLEWOOD | Unverified | - | - |
| 20-19-212-027-0000 | 6420 S HERMITAGE AVE | Owned by City | - | RS-3 | 15 WEST ENGLEWOOD | Partially Verified | - | - |
| 20-18-425-025-0000 | 6220 S WOLCOTT AVE | Owned by City | - | RS-3 | 15 WEST ENGLEWOOD | Partially Verified | - | - |
| 20-19-203-031-0000 | 6334 S WOOD ST | Owned by City | - | RS-3 | 15 WEST ENGLEWOOD | Unverified | - | - |
| 20-18-427-011-0000 | 6229 S HONORE ST | Owned by City | - | RS-3 | 15 WEST ENGLEWOOD | Unverified | - | - |
| 20-18-412-019-0000 | 6000 S HERMITAGE AVE | Owned by City | - | RS-3 | 15 WEST ENGLEWOOD | Unverified | - | - |
| 20-19-229-030-0000 | 6628 S PAULINA ST | Owned by City | - | RS-3 | 15 WEST ENGLEWOOD | Unverified | - | _ |
| 20-18-403-034-0000 | 5932 S WOOD ST | Owned by City | _ | RS-3 | 15 WEST ENGLEWOOD | Unverified | = | _ |
| 20-18-117-033-0000 | 5744 S SEELEY AVE | Owned by City | | RS-3 | 15 WEST ENGLEWOOD | Unverified | _ | _ |
| 20-18-425-032-0000 | 6242 S WOLCOTT AVE | | _ | RS-3 | 15 WEST ENGLEWOOD | Unverified | | |
| | | Owned by City | | | | | - | - |
| 20-19-203-028-0000 | 6326 S WOOD ST | Owned by City | - | RS-3 | 15 WEST ENGLEWOOD | Unverified | - | - |
| 20-18-427-008-0000 | 6221 S HONORE ST | Owned by City | - | RS-3 | 15 WEST ENGLEWOOD | Unverified | - | - |
| 20-19-205-011-0000 | 6321 S HERMITAGE AVE | Owned by City | - | RS-3 | 15 WEST ENGLEWOOD | Partially Verified | - | - |
| 20-19-215-034-0000 | 6448 S ASHLAND AVE | Owned by City | - | C1-2 | 15 WEST ENGLEWOOD | Unverified | - | - |
| 20-19-231-026-0000 | 6632 S ASHLAND AVE | Owned by City | - | C1-2 | 15 WEST ENGLEWOOD | Unverified | - | - |
| 20-19-212-011-0000 | 6431 S WOOD ST | Owned by City | - | RS-3 | 15 WEST ENGLEWOOD | Unverified | - | _ |
| 20-18-429-005-0000 | 6211 S HERMITAGE AVE | Owned by City | | RS-3 | 15 WEST ENGLEWOOD | Unverified | _ | _ |
| | 6001 S WOLCOTT AVE | | | | | | | |
| 20-18-410-001-0000 | | Owned by City | - | RS-3 | 15 WEST ENGLEWOOD | Partially Verified | - | - |
| 20-19-215-011-0000 | 6427 S MARSHFIELD AVE | Owned by City | - | RS-3 | 15 WEST ENGLEWOOD | Unverified | = | - |
| 20-19-200-007-0000 | 6315 S DAMEN AVE | Owned by City | - | RS-3 | 15 WEST ENGLEWOOD | Unverified | - | - |
| 20-19-230-026-0000 | 6620 S MARSHFIELD AVE | Owned by City | - | RS-3 | 15 WEST ENGLEWOOD | Unverified | - | - |
| 20-19-222-016-0000 | 6545 S PAULINA ST | Owned by City | - | RS-3 | 15 WEST ENGLEWOOD | Unverified | - | - |
| 20-18-426-023-0000 | 6214 S HONORE ST | Owned by City | - | RS-3 | 15 WEST ENGLEWOOD | Partially Verified | - | - |
| 20-18-412-023-0000 | 6010 S HERMITAGE AVE | Owned by City | - | RS-3 | 15 WEST ENGLEWOOD | Unverified | - | _ |
| 20-18-422-021-0000 | 6153 S PAULINA ST | Owned by City | | RS-3 | 15 WEST ENGLEWOOD | Unverified | - | _ |
| 20-18-430-027-0000 | 6240 S MARSHFIELD AVE | Owned by City | _ | RS-3 | 15 WEST ENGLEWOOD | Unverified | - | _ |
| | | | _ | | | Unverified | _ | |
| 20-18-411-010-0000 | | Owned her City | - | | | onvermen | - | - |
| | 6025 S HONORE ST | Owned by City | | RS-3 | 15 WEST ENGLEWOOD | | - | - |
| 20-19-203-001-0000 | 6025 S HONORE ST 1821 W 63RD ST | Owned by City | - | RS-3 | 15 WEST ENGLEWOOD | Unverified | | |
| 20-19-203-001-0000 20-18-112-018-0000 | 6025 S HONORE ST | | - | | | | - | - |
| | 6025 S HONORE ST 1821 W 63RD ST | Owned by City | = = = | RS-3 | 15 WEST ENGLEWOOD | Unverified | - | - |
| 20-18-112-018-0000 | 6025 S HONORE ST 1821 W 63RD ST 5602 S DAMEN AVE | Owned by City Owned by City | - | RS-3 RS-3 | 15 WEST ENGLEWOOD 15 WEST ENGLEWOOD | Unverified Unverified | - | - |
| 20-18-112-018-0000 20-18-410-016-0000 | 6025 S HONORE ST 1821 W 63RD ST 5602 S DAMEN AVE 6043 S WOLCOTT AVE 5944 S MARSHFIELD AVE | Owned by City Owned by City Owned by City Owned by City | - | RS-3 RS-3 RS-3 | 15 WEST ENGLEWOOD 15 WEST ENGLEWOOD 15 WEST ENGLEWOOD 15 WEST ENGLEWOOD | Unverified Unverified Partially Verified | - - - | - |
| 20-18-112-018-0000 20-18-410-016-0000 20-18-406-041-0000 20-18-429-009-0000 | 6025 S HONORE ST 1821 W 63RD ST 5602 S DAMEN AVE 6043 S WOLCOTT AVE 5944 S MARSHFIELD AVE 6223 S HERMITAGE AVE | Owned by City Owned by City Owned by City Owned by City Owned by City | - | RS-3 RS-3 RS-3 RS-3 | 15 WEST ENGLEWOOD 15 WEST ENGLEWOOD 15 WEST ENGLEWOOD 15 WEST ENGLEWOOD 15 WEST ENGLEWOOD | Unverified Unverified Partially Verified Partially Verified Partially Verified | - - - | - |
| 20-18-112-018-0000 20-18-410-016-0000 20-18-406-041-0000 20-18-429-009-0000 20-18-425-031-0000 | 6025 S HONORE ST 1821 W 63RD ST 5602 S DAMEN AVE 6043 S WOLCOTT AVE 5944 S MARSHFIELD AVE 6223 S HERMITAGE AVE 6224 S WOLCOTT AVE | Owned by City Owned by City Owned by City Owned by City Owned by City Owned by City | - | RS-3 RS-3 RS-3 RS-3 RS-3 | 15 WEST ENGLEWOOD | Unverified Unverified Partially Verified Partially Verified Partially Verified Unverified | - - - - | - |
| 20-18-112-018-0000 20-18-410-016-0000 20-18-406-041-0000 20-18-429-009-0000 20-18-425-031-0000 20-19-204-016-0000 | 6025 S HONORE ST 1821 W 63RD ST 5602 S DAMEN AVE 6043 S WOLCOTT AVE 5944 S MARSHFIELD AVE 6223 S HERMITAGE AVE 6224 S WOLCOTT AVE 6339 S WOOD ST | Owned by City | - | RS-3 RS-3 RS-3 RS-3 RS-3 RS-3 | 15 WEST ENGLEWOOD | Unverified Unverified Partially Verified Partially Verified Partially Verified Unverified Unverified | | - |
| 20-18-112-018-0000 20-18-410-016-0000 20-18-406-041-0000 20-18-429-009-0000 20-18-425-031-0000 20-19-204-016-0000 20-19-212-013-0000 | 6025 S HONORE ST 1821 W 63RD ST 5602 S DAMEN AVE 6043 S WOLCOTT AVE 5944 S MARSHFIELD AVE 6223 S HERMITAGE AVE 6234 S WOLCOTT AVE 6339 S WOOD ST 6439 S WOOD ST | Owned by City | - - - - - | RS-3 RS-3 RS-3 RS-3 RS-3 RS-3 RS-3 | 15 WEST ENGLEWOOD | Unverified Unverified Partially Verified Partially Verified Partially Verified Unverified Unverified Unverified Unverified | - - - - - | - |
| 20-18-112-018-0000 20-18-410-016-0000 20-18-406-041-0000 20-18-429-009-0000 20-18-425-031-0000 20-19-204-016-0000 20-19-212-013-0000 20-18-427-022-0000 | 6025 S HONORE ST 1821 W 63RD ST 5602 S DAMEN AVE 6043 S WOLCOTT AVE 5944 S MARSHFIELD AVE 6223 S HERNITAGE AVE 6234 S WOLCOTT AVE 6339 S WOOD ST 6439 S WOOD ST 6208 S WOOD ST | Owned by City Owned by City | - | RS-3 RS-3 RS-3 RS-3 RS-3 RS-3 RS-3 RS-3 | 15 WEST ENGLEWOOD | Unverified Unverified Partially Verified Partially Verified Partially Verified Unverified Unverified Unverified Unverified Partially Verified | | - |
| 20-18-112-018-0000 20-18-410-016-0000 20-18-406-041-0000 20-18-429-009-0000 20-18-429-009-0000 20-19-204-016-0000 20-19-212-013-0000 20-18-427-022-0000 20-18-412-024-0000 | 6025 S HONORE ST 1821 W 63RD ST 5602 S DAMEN AVE 6043 S WOLCOTT AVE 5944 S MARSHFIELD AVE 6223 S HERMITAGE AVE 6234 S WOLCOTT AVE 6339 S WOOD ST 6439 S WOOD ST 6208 S WOOD ST 6014 S HERMITAGE AVE | Owned by City Owned by City | - - - - - | RS-3 RS-3 RS-3 RS-3 RS-3 RS-3 RS-3 RS-3 | 15 WEST ENGLEWOOD | Unverified Unverified Partially Verified Partially Verified Partially Verified Unverified Unverified Unverified Partially Verified Unverified Unverified Unverified | - - - - - | - |
| 20-18-112-018-0000 20-18-410-016-0000 20-18-406-041-0000 20-18-429-009-0000 20-18-425-031-0000 20-19-204-016-0000 20-19-212-013-0000 20-18-427-022-0000 | 6025 S HONORE ST 1821 W 63RD ST 5602 S DAMEN AVE 6043 S WOLCOTT AVE 5944 S MARSHFIELD AVE 6223 S HERNITAGE AVE 6234 S WOLCOTT AVE 6339 S WOOD ST 6439 S WOOD ST 6208 S WOOD ST | Owned by City Owned by City | - - - - - | RS-3 RS-3 RS-3 RS-3 RS-3 RS-3 RS-3 RS-3 | 15 WEST ENGLEWOOD | Unverified Unverified Partially Verified Partially Verified Partially Verified Unverified Unverified Unverified Unverified Partially Verified | - - - - - | - |
| 20-18-112-018-0000 20-18-410-016-0000 20-18-406-041-0000 20-18-429-009-0000 20-18-429-009-0000 20-19-204-016-0000 20-19-212-013-0000 20-18-427-022-0000 20-18-412-024-0000 | 6025 S HONORE ST 1821 W 63RD ST 5602 S DAMEN AVE 6043 S WOLCOTT AVE 5944 S MARSHFIELD AVE 6223 S HERMITAGE AVE 6234 S WOLCOTT AVE 6339 S WOOD ST 6439 S WOOD ST 6208 S WOOD ST 6014 S HERMITAGE AVE | Owned by City Owned by City | - - - - - | RS-3 RS-3 RS-3 RS-3 RS-3 RS-3 RS-3 RS-3 | 15 WEST ENGLEWOOD | Unverified Unverified Partially Verified Partially Verified Partially Verified Unverified Unverified Unverified Partially Verified Unverified Unverified Unverified | - - - - - | - |
| 20-18-112-018-0000 20-18-410-016-0000 20-18-406-041-0000 20-18-429-009-0000 20-18-425-031-0000 20-19-204-016-0000 20-19-212-013-0000 20-18-427-022-0000 20-18-412-024-0000 20-18-411-016-0000 | 6025 S HONORE ST 1821 W 63RD ST 5602 S DAMEN AVE 6043 S WOLCOTT AVE 5944 S MARSHFIELD AVE 6223 S HERMITAGE AVE 6234 S WOLCOTT AVE 6339 S WOOD ST 6208 S WOOD ST 6208 S WOOD ST 6014 S HERMITAGE AVE 6014 S HONORE ST | Owned by City Owned by City | - - - - - | RS-3 RS-3 RS-3 RS-3 RS-3 RS-3 RS-3 RS-3 | 15 WEST ENGLEWOOD | Unverified Unverified Partially Verified Partially Verified Unverified Unverified Unverified Unverified Unverified Partially Verified Partially Verified Partially Verified | - - - - - | - |
| 20-18-112-018-0000 20-18-410-016-0000 20-18-406-041-0000 20-18-429-009-0000 20-18-429-009-0000 20-19-204-016-0000 20-19-212-013-0000 20-18-412-024-0000 20-18-411-016-0000 20-18-412-022-0000 20-18-412-022-0000 20-19-225-010-0000 | 6025 S HONORE ST 1821 W 63RD ST 5602 S DAMEN AVE 6043 S WOLCOTT AVE 5944 S MARSHFIELD AVE 6223 S HERMITAGE AVE 6224 S WOLCOTT AVE 6339 S WOOD ST 6439 S WOOD ST 6014 S HERMITAGE AVE 6041 S HONORE ST 6003 S WOOD ST 6603 S WINORE ST | Owned by City | - - - - - - - - | RS-3 RS-3 RS-3 RS-3 RS-3 RS-3 RS-3 RS-3 | 15 WEST ENGLEWOOD | Unverified Unverified Partially Verified Partially Verified Partially Verified Unverified Unverified Unverified Unverified Unverified Partially Verified Partially Verified Unverified Partially Verified Unverified | - - - - - | - |
| 20-18-112-018-0000 20-18-410-016-0000 20-18-406-041-0000 20-18-429-009-0000 20-18-425-031-0000 20-19-210-016-0000 20-19-212-013-0000 20-18-427-022-0000 20-18-411-016-0000 20-18-411-002-0000 20-18-412-002-0000 20-18-412-002-0000 20-18-420-040-0000 20-18-420-040-0000 | 6025 S HONORE ST 1821 W 63RD ST 5602 S DAMEN AVE 6043 S WOLCOTT AVE 5944 S MARSHFIELD AVE 6223 S HERMITAGE AVE 6234 S WOLCOTT AVE 6339 S WOOD ST 6208 S WOOD ST 6208 S WOOD ST 6014 S HERMITAGE AVE 6041 S HONORE ST 6003 S WOOD ST | Owned by City | - - - - - - - - | RS-3 RS-3 RS-3 RS-3 RS-3 RS-3 RS-3 RS-3 | 15 WEST ENGLEWOOD | Unverified Unverified Partially Verified Partially Verified Partially Verified Unverified Unverified Unverified Unverified Partially Verified Partially Verified Partially Verified Unverified Unverified Unverified Unverified Unverified Unverified | - - - - - | - |
| 20-18-112-018-0000 20-18-410-016-0000 20-18-420-041-0000 20-18-425-031-0000 20-18-425-031-0000 20-19-212-013-0000 20-18-427-022-0000 20-18-412-024-0000 20-18-412-011-016-0000 20-18-412-002-0000 20-18-412-002-0000 20-18-212-018-0000 20-18-212-018-0000 20-18-212-018-0000 | 6025 S HONORE ST 1821 W 63RD ST 5602 S DAMEN AVE 6043 S WOLCOTT AVE 5944 S MARSHFIELD AVE 6223 S HERNITAGE AVE 6234 S WOLCOTT AVE 6399 S WOOD ST 6208 S WOOD ST 6208 S WOOD ST 6014 S HERNITAGE AVE 6031 S HORORE ST 6003 S WOOD ST 6625 S WINCHESTER AVE 6156 S HERNITAGE AVE 5604 S HERNITAGE AVE | Owned by City | - - - - - - - - | RS-3 RS-3 RS-3 RS-3 RS-3 RS-3 RS-3 RS-3 | 15 WEST ENGLEWOOD | Unverified Unverified Partially Verified Partially Verified Partially Verified Unverified | - - - - - | - |
| 20-18-112-018-0000 20-18-410-016-0000 20-18-406-041-0000 20-18-429-009-0000 20-18-429-009-0000 20-19-204-016-0000 20-19-212-013-0000 20-18-427-022-0000 20-18-411-016-0000 20-18-412-022-0000 20-18-412-022-0000 20-18-420-0000 20-18-420-0000 20-18-420-0000 20-18-420-048-0000 20-18-421-024-0000 20-18-421-07-07-0000 | 6025 S HONORE ST 1821 W 63RD ST 5602 S DAMEN AVE 6043 S WOLCOTT AVE 5944 S MARSHFIELD AVE 6223 S HERMITAGE AVE 6234 S WOLCOTT AVE 6339 S WOOD ST 6439 S WOOD ST 6014 S HERMITAGE AVE 6041 S HONORE ST 6003 S WOOD ST 6625 S WINCHESTER AVE 6156 S HERMITAGE AVE 6045 S HERMITAGE AVE 6045 S HERMITAGE AVE 6045 S HERMITAGE AVE | Owned by City | | RS-3 RS-3 RS-3 RS-3 RS-3 RS-3 RS-3 RS-3 | 15 WEST ENGLEWOOD | Unverified Unverified Partially Verified Partially Verified Partially Verified Unverified | - - - - - | - |
| 20-18-112-018-0000 20-18-410-016-0000 20-18-420-041-0000 20-18-425-031-0000 20-18-425-031-0000 20-19-204-016-0000 20-19-212-013-0000 20-18-427-022-0000 20-18-411-016-0000 20-18-412-002-0000 20-18-412-002-0000 20-18-412-002-0000 20-18-212-024-0000 20-18-212-024-0000 20-18-212-024-0000 20-18-212-024-0000 20-18-212-024-0000 20-18-212-024-0000 | 6025 S HONORE ST 1821 W 63RD ST 5602 S DAMEN AVE 6043 S WOLCOTT AVE 5944 S MARSHFIELD AVE 6223 S HERMITAGE AVE 6223 S HERMITAGE AVE 6239 S WOOD ST 6208 S WOOD ST 6208 S WOOD ST 6014 S HERMITAGE AVE 6041 S HONORE ST 6003 S WOOD ST 625 S WINCHESTER AVE 6156 S HERMITAGE AVE 5645 S HERMITAGE AVE 5645 S HERMITAGE AVE 5645 S HERMITAGE AVE 5645 S HONORE ST 1712 W 63RD ST | Owned by City | - - - - - - - - | RS-3 RS-3 RS-3 RS-3 RS-3 RS-3 RS-3 RS-3 | 15 WEST ENGLEWOOD | Unverified Unverified Partially Verified Partially Verified Partially Verified Unverified Unverified Unverified Unverified Partially Verified Partially Verified Partially Verified Unverified Unverified Unverified Unverified Unverified Unverified Unverified Unverified Unverified | | - |
| 20-18-112-018-0000 20-18-410-016-0000 20-18-420-041-0000 20-18-425-031-0000 20-18-425-031-0000 20-19-212-013-0000 20-18-427-022-0000 20-18-412-024-0000 20-18-412-012-0000 20-18-412-012-0000 20-18-412-012-0000 20-18-412-012-0000 20-18-412-012-0000 20-18-412-012-0000 20-18-412-012-0000 20-18-412-012-0000 20-18-412-012-0000 20-18-412-012-0000 20-18-412-012-0000 20-18-412-012-0000 20-18-412-012-0000 20-18-412-012-0000 20-18-412-012-0000 | 6025 S HONORE ST 1821 W 63RD ST 5602 S DAMEN AVE 6043 S WOLCOTT AVE 5944 S MARSHFIELD AVE 6223 S HERNITAGE AVE 6234 S WOLCOTT AVE 6399 S WOOD ST 6208 S WOOD ST 6208 S WOOD ST 6014 S HERNITAGE AVE 6031 S HORORE ST 6003 S WOOD ST 6625 S WINCHESTER AVE 6156 S HERNITAGE AVE 5604 S HERNITAGE AVE 5604 S HERNITAGE AVE 5156 S HERNITAGE AVE 51712 W 63RD ST 61712 W 63RD ST 6037 S HERNITAGE AVE | Owned by City | | RS-3 RS-3 RS-3 RS-3 RS-3 RS-3 RS-3 RS-3 | 15 WEST ENGLEWOOD | Unverified Unverified Partially Verified Partially Verified Partially Verified Unverified | - - - - - | - |
| 20-18-112-018-0000 20-18-410-016-0000 20-18-406-041-0000 20-18-426-041-0000 20-18-429-009-0000 20-18-429-031-0000 20-19-212-013-0000 20-19-212-013-0000 20-18-412-022-0000 20-18-412-022-0000 20-18-412-022-0000 20-18-412-024-0000 20-18-429-048-0000 20-18-429-048-0000 20-18-429-038-0000 20-18-429-038-0000 20-18-431-016-0000 20-18-439-016-0000 | 6025 S HONORE ST 1821 W 63RD ST 5602 S DAMEN AVE 6043 S WOLCOTT AVE 5944 S MARSHFIELD AVE 6223 S HERMITAGE AVE 6234 S WOOD ST 6439 S WOOD ST 6208 S WOOD ST 6014 S HERMITAGE AVE 6041 S HONORE ST 6003 S WOOD ST 6025 S WINCHESTER AVE 6156 S HERMITAGE AVE 6045 HERMITAGE AVE 6045 HERMITAGE AVE 6045 HERMITAGE AVE 6037 S HERMITAGE AVE 6037 S HERMITAGE AVE | Owned by City | | RS-3 RS-3 RS-3 RS-3 RS-3 RS-3 RS-3 RS-3 | 15 WEST ENGLEWOOD | Unverified Unverified Partially Verified Partially Verified Partially Verified Unverified Partially Verified Partially Verified | | - |
| 20-18-112-018-0000 20-18-410-016-0000 20-18-420-041-0000 20-18-425-031-0000 20-18-425-031-0000 20-19-204-016-0000 20-19-212-013-0000 20-18-427-022-0000 20-18-417-024-0000 20-18-411-016-0000 20-18-412-002-0000 20-18-212-024-0000 20-18-212-024-0000 20-18-212-024-0000 20-18-213-016-0000 20-18-213-016-0000 20-18-413-016-0000 20-18-413-016-0000 20-18-413-016-0000 20-18-413-016-0000 20-18-413-016-0000 | 6025 S HONORE ST 1821 W 63RD ST 5602 S DAMEN AVE 6043 S WOLCOTT AVE 5944 S MARSHFIELD AVE 6223 S HERNITIAGE AVE 6234 S WOLCOTT AVE 6339 S WOOD ST 6208 S WOOD ST 6208 S WOOD ST 6004 S HERNITIAGE AVE 6004 S HONORE ST 6003 S WOOD ST 6155 S HERNITIAGE AVE 6156 S HERNITIAGE AVE 6165 S HERNITIAGE AVE 6003 S WOOD ST 6208 S WINCHESTER AVE 61605 S HERNITIAGE AVE 6003 S WINCHESTER AVE 6033 S WINCHESTER AVE 6326 S HERNITIAGE AVE | Owned by City | | RS-3 RS-3 RS-3 RS-3 RS-3 RS-3 RS-3 RS-3 | 15 WEST ENGLEWOOD | Unverified Unverified Partially Verified Partially Verified Partially Verified Unverified Unverified Unverified Unverified Unverified Partially Verified Partially Verified Partially Verified Unverified | | - |
| 20-18-112-018-0000 20-18-410-016-0000 20-18-420-041-0000 20-18-425-031-0000 20-18-425-031-0000 20-19-212-013-0000 20-19-212-013-0000 20-18-412-024-0000 20-18-412-024-0000 20-18-412-012-0000 20-18-412-002-0000 20-18-225-010-0000 20-18-225-010-0000 20-18-212-024-0000 20-18-212-024-0000 20-18-412-002-0000 20-18-412-002-0000 20-18-413-016-0000 20-18-409-010-0000 20-18-409-010-0000 20-19-212-037-0000 | 6025 S HONORE ST 1821 W 63RD ST 5602 S DAMEN AVE 6043 S WOLCOTT AVE 5944 S MARSHFIELD AVE 6223 S HERNITAGE AVE 6234 S WOLCOTT AVE 6399 S WOOD ST 6208 S WOOD ST 6208 S WOOD ST 6014 S HERNITAGE AVE 6031 S HORORE ST 6003 S WOOD ST 6625 S WINCHESTER AVE 6156 S HERNITAGE AVE 5604 S HERNITAGE AVE 6219 S HONORE ST 1121 W 63RD ST 6037 S HERNITAGE AVE 6032 S WINCHESTER AVE 6239 S HORORE ST 6037 S HERNITAGE AVE 6032 S WINCHESTER AVE 6033 S WINCHESTER AVE 6032 S HERNITAGE AVE | Owned by City | | RS-3 RS-3 RS-3 RS-3 RS-3 RS-3 RS-3 RS-3 | 15 WEST ENGLEWOOD | Unverified Unverified Partially Verified Partially Verified Partially Verified Unverified Partially Verified Partially Verified Partially Verified Partially Verified Partially Verified | | - |
| 20-18-112-018-0000 20-18-410-016-0000 20-18-420-041-0000 20-18-425-031-0000 20-18-425-031-0000 20-19-204-016-0000 20-19-212-013-0000 20-18-427-022-0000 20-18-417-024-0000 20-18-411-016-0000 20-18-412-002-0000 20-18-212-024-0000 20-18-212-024-0000 20-18-212-024-0000 20-18-213-016-0000 20-18-213-016-0000 20-18-413-016-0000 20-18-413-016-0000 20-18-413-016-0000 20-18-413-016-0000 20-18-413-016-0000 | 6025 S HONORE ST 1821 W 63RD ST 5602 S DAMEN AVE 6043 S WOLCOTT AVE 5944 S MARSHFIELD AVE 6223 S HERNITIAGE AVE 6234 S WOLCOTT AVE 6339 S WOOD ST 6208 S WOOD ST 6208 S WOOD ST 6004 S HERNITIAGE AVE 6004 S HONORE ST 6003 S WOOD ST 6155 S HERNITIAGE AVE 6156 S HERNITIAGE AVE 6165 S HERNITIAGE AVE 6003 S WOOD ST 6208 S WINCHESTER AVE 61605 S HERNITIAGE AVE 6003 S WINCHESTER AVE 6033 S WINCHESTER AVE 6326 S HERNITIAGE AVE | Owned by City | | RS-3 RS-3 RS-3 RS-3 RS-3 RS-3 RS-3 RS-3 | 15 WEST ENGLEWOOD | Unverified Unverified Partially Verified Partially Verified Partially Verified Unverified Unverified Unverified Unverified Unverified Partially Verified Partially Verified Partially Verified Unverified | | - |
| 20-18-112-018-0000 20-18-410-016-0000 20-18-420-041-0000 20-18-425-031-0000 20-18-425-031-0000 20-19-212-013-0000 20-19-212-013-0000 20-18-412-024-0000 20-18-412-024-0000 20-18-412-012-0000 20-18-412-002-0000 20-18-225-010-0000 20-18-225-010-0000 20-18-212-024-0000 20-18-212-024-0000 20-18-412-002-0000 20-18-412-002-0000 20-18-413-016-0000 20-18-409-010-0000 20-18-409-010-0000 20-19-212-037-0000 | 6025 S HONORE ST 1821 W 63RD ST 5602 S DAMEN AVE 6043 S WOLCOTT AVE 5944 S MARSHFIELD AVE 6223 S HERNITAGE AVE 6234 S WOLCOTT AVE 6399 S WOOD ST 6208 S WOOD ST 6208 S WOOD ST 6014 S HERNITAGE AVE 6031 S HORORE ST 6003 S WOOD ST 6625 S WINCHESTER AVE 6156 S HERNITAGE AVE 5604 S HERNITAGE AVE 6219 S HONORE ST 1121 W 63RD ST 6037 S HERNITAGE AVE 6032 S WINCHESTER AVE 6239 S HORORE ST 6037 S HERNITAGE AVE 6032 S WINCHESTER AVE 6033 S WINCHESTER AVE 6032 S HERNITAGE AVE | Owned by City | | RS-3 RS-3 RS-3 RS-3 RS-3 RS-3 RS-3 RS-3 | 15 WEST ENGLEWOOD | Unverified Unverified Partially Verified Partially Verified Partially Verified Unverified Partially Verified Unverified | | - |
| 20-18-112-018-0000 20-18-410-016-0000 20-18-406-041-0000 20-18-426-041-0000 20-18-425-031-0000 20-18-425-031-0000 20-19-212-013-0000 20-19-212-013-0000 20-18-412-022-0000 20-18-412-022-0000 20-18-412-022-0000 20-18-412-002-0000 20-18-225-010-0000 20-18-225-010-0000 20-18-220-02000 20-18-212-024-0000 20-18-212-024-0000 20-18-212-024-0000 20-18-213-016-0000 20-18-213-016-0000 20-18-212-038-0000 20-19-212-037-0000 20-19-212-037-0000 20-19-212-037-0000 | 6025 S HONORE ST 1821 W 63RD ST 5602 S DAMEN AVE 6043 S WOLCOTT AVE 5944 S MARSHFIELD AVE 6223 S HERMITAGE AVE 6234 S WOLCOTT AVE 6339 S WOOD ST 6439 S WOOD ST 6439 S WOOD ST 6014 S HERMITAGE AVE 6041 S HONORE ST 6003 S WOOD ST 6014 S HERMITAGE AVE 6052 S WINCHESTER AVE 6156 S HERMITAGE AVE 5604 S HERMITAGE AVE 6037 S HERMITAGE AVE 6037 S HERMITAGE AVE 6032 S WINCHESTER AVE 6326 S HERMITAGE AVE 6036 S HERMITAGE AVE 6037 S HERMITAGE AVE | Owned by City | | RS-3 RS-3 RS-3 RS-3 RS-3 RS-3 RS-3 RS-3 | 15 WEST ENGLEWOOD | Unverified Unverified Partially Verified Partially Verified Partially Verified Unverified | | - |
| 20-18-112-018-0000 20-18-410-016-0000 20-18-420-041-0000 20-18-425-031-0000 20-18-425-031-0000 20-19-204-016-0000 20-19-212-013-0000 20-18-427-022-0000 20-18-417-024-0000 20-18-411-016-0000 20-18-412-002-0000 20-18-412-002-0000 20-18-212-024-0000 20-18-212-024-0000 20-18-213-027-0000 20-18-213-018-010000 20-18-213-018-010000 20-18-213-018-010000 20-18-213-018-0000 20-18-213-018-0000 20-18-213-018-0000 20-18-213-018-0000 20-18-213-018-0000 20-18-213-018-0000 20-18-213-018-0000 | 6025 S HONORE ST 1821 W 63RD ST 5602 S DAMEN AVE 6043 S WOLCOTT AVE 5944 S MARSHFIELD AVE 6223 S HERNITIAGE AVE 6234 S WOLCOTT AVE 6339 S WOOD ST 6208 S WOOD ST 6208 S WOOD ST 6014 S HERNITIAGE AVE 6041 S HONORE ST 6003 S WOOD ST 6155 S HERNITIAGE AVE 6156 S HERNITIAGE AVE 6165 S HERNITIAGE AVE 6041 S HONORE ST 6071 S HONORE ST 6071 S HERNITIAGE AVE 6165 S HERNITIAGE AVE 6219 S HONORE ST 6073 S HERNITIAGE AVE 6325 S HERNITIAGE AVE 6326 S HERNITIAGE AVE 6326 S HERNITIAGE AVE 6452 S HERNITIAGE AVE | Owned by City | | RS-3 RS-3 RS-3 RS-3 RS-3 RS-3 RS-3 RS-3 | 15 WEST ENGLEWOOD | Unverified Unverified Partially Verified Partially Verified Partially Verified Unverified Partially Verified Unverified | | - |

| 20-18-430-017-0000 | 6212 S MARSHFIELD AVE | Owned by City - | RS-3 | 15 WEST ENGLEWOOD | Unverified - | - |
|------------------------------------------------------------------------------------------------------------------------------------------------------------------------------------------------------------------|-------------------------------------------------------------------------------------------------------------------------------------------------------------------------------------|-----------------------------------------------------------------------------------------------------------------------------------------------------------------------------------------------------|--------------------------------------------------------------|------------------------------------------------------------------------------------------------------------------------|-------------------------------------------------------------------------------------------------------------------------|---------------------------------|
| 20-19-208-034-0000 | 6432 S WINCHESTER AVE | Owned by City - | RS-3 | 15 WEST ENGLEWOOD | Partially Verified - | - |
| 20-18-430-007-0000 | 6231 S PAULINA ST | Owned by City - | RS-3 | 15 WEST ENGLEWOOD | Unverified - | - |
| 20-07-404-001-0000 20-17-407-029-0000 | 1757 W 51ST ST 5942 S HALSTED ST | Owned by City - Owned by City - | B3-1 B2-2 | 16 NEW CITY 16 ENGLEWOOD | Unverified - Unverified - | - |
| 20-16-308-031-0000 | 6038 S UNION AVE | Owned by City - | RS-3 | 16 ENGLEWOOD | Unverified - | _ |
| 20-07-417-013-0000 | 5331 S WINCHESTER AVE | Owned by City - | RS-3 | 16 NEW CITY | Unverified - | - |
| 20-17-406-018-0000 | 5947 S PEORIA ST | Owned by City - | RS-3 | 16 ENGLEWOOD | Unverified - | - |
| 20-17-407-022-0000 | 5912 S HALSTED ST | Owned by City - | B2-2 | 16 ENGLEWOOD | Unverified - | - |
| 20-17-423-073-0000 | 807 W 61ST ST | Owned by City - | B2-2 | 16 ENGLEWOOD | Unverified - | - |
| 20-20-102-003-0000 | 1447 W 63RD ST | Owned by City - | B3-2 | 16 WEST ENGLEWOOD | Partially Verified | 11/15/2005 - |
| 20-17-405-014-0000 | 5923 S SANGAMON ST | Owned by City - | RS-3 | 16 ENGLEWOOD | Unverified - | - |
| 20-17-407-025-0000 | 5920 S HALSTED ST | Owned by City - | B2-2 | 16 ENGLEWOOD | Unverified - | - |
| 20-17-407-004-0000 20-16-300-008-0000 | 815 W 59TH ST 5919 S HALSTED ST | Owned by City - Owned by City - | C1-1 B2-2 | 16 ENGLEWOOD 16 ENGLEWOOD | Unverified - Unverified - | _ |
| 20-16-300-027-0000 | 5918 S EMERALD AVE | Owned by City - | RS-3 | 16 ENGLEWOOD | Unverified - | _ |
| 20-16-300-006-0000 | 5913 S HALSTED ST | Owned by City - | B2-2 | 16 ENGLEWOOD | Unverified - | - |
| 20-17-415-008-0000 | 6031 S GREEN ST | Owned by City - | RS-3 | 16 ENGLEWOOD | Verified | 7/28/1999 - |
| 20-16-307-018-0000 | 740 W 60TH PL | Owned by City - | RS-3 | 16 ENGLEWOOD | Unverified - | - |
| 20-16-307-002-0000 | 6011 S HALSTED ST | Owned by City - | B2-2 | 16 ENGLEWOOD | Unverified - | - |
| 20-16-307-016-0000 | 715 W 60TH ST | Owned by City - | RS-3 | 16 ENGLEWOOD | Unverified - | - |
| 20-17-407-031-0000 | 5948 S HALSTED ST | Owned by City - | B2-2 | 16 ENGLEWOOD | Unverified - | - |
| 20-16-300-018-0000 | 5949 S HALSTED ST | Owned by City - | B2-2 | 16 ENGLEWOOD | Unverified - | - |
| 20-17-405-036-0000 20-07-429-029-0000 | 5932 S PEORIA ST 5436 S PAULINA ST | Owned by City - Owned by City - | RS-3 RS-3 | 16 ENGLEWOOD 16 NEW CITY | Unverified - Unverified - | - |
| 20-20-205-031-0000 | 6356 S PEORIA ST | Owned by City - | RT-4 | 16 ENGLEWOOD | Unverified - | |
| 20-16-324-034-0000 | 706 W 63RD ST | Owned by City - | PD 74 | 16 ENGLEWOOD | Unverified - | _ |
| 20-17-431-002-0000 | 6217 S GREEN ST | Owned by City - | C1-3 | 16 ENGLEWOOD | Unverified - | - |
| 20-16-318-080-0000 | 6150 S WALLACE ST | Owned by City - | RS-3 | 16 ENGLEWOOD | Unverified - | - |
| 20-17-423-058-0000 | 806 W 63RD ST | Owned by City - | PD 1227 | 16 ENGLEWOOD | Unverified - | - |
| 20-16-315-104-0000 | 6123 S HALSTED ST | Owned by City - | B2-2 | 16 ENGLEWOOD | Unverified - | - |
| 20-17-415-031-0000 | 6050 S HALSTED ST | Owned by City - | B2-2 | 16 ENGLEWOOD | Unverified - | - |
| 20-07-305-026-0000 | 2019 W JAMES ST | Owned by City - | RS-3 | 16 NEW CITY | Unverified - | |
| 19-13-311-016-0000 | 6049 S WHIPPLE ST | Owned by City - | RS-3 | 16 CHICAGO LAWN | Verified | 7/29/1997 - |
| 20-17-305-014-0000 | 5922 S ADA ST | Owned by City - | RS-3 | 16 WEST ENGLEWOOD 16 ENGLEWOOD | Verified | 3/19/1991 - |
| 20-17-406-043-0000 20-16-300-042-0000 | 5944 S GREEN ST 734 W 60TH ST | Owned by City - Owned by City - | RS-3 B2-2 | 16 ENGLEWOOD | Partially Verified - Partially Verified - | |
| 20-20-408-014-0000 | 6833 S RACINE AVE | Owned by City - | B1-1 | 16 ENGLEWOOD | Verified | 5/21/1975 - |
| 20-20-214-009-0000 | 6427 S PEORIA ST | Owned by City - | RT-4 | 16 ENGLEWOOD | Partially Verified - | |
| 20-16-318-016-0000 | 725 W 61ST PL | Owned by City - | RS-3 | 16 ENGLEWOOD | Partially Verified - | - |
| 20-16-309-028-0000 | 644 W 61ST ST | Owned by City - | RS-3 | 16 ENGLEWOOD | Partially Verified - | - |
| 20-17-400-047-0000 | 5950 S RACINE AVE | Owned by City - | C1-1 | 16 WEST ENGLEWOOD | Partially Verified | 2/17/1970 - |
| 20-08-308-024-0000 | 5212 S JUSTINE ST | Owned by City - | RS-3 | 16 NEW CITY | Verified | 6/16/2004 - |
| 20-20-317-002-0000 | 1519 W 69TH ST | Owned by City - | RS-3 | 16 WEST ENGLEWOOD | Verified | 3/1/2000 - |
| 20-20-308-009-0000 | 6831 S ASHLAND AVE | Owned by City - | C1-2 | 16 WEST ENGLEWOOD | Verified | 2/14/2002 - |
| 20-17-218-024-0000 | 5759 S ABERDEEN ST | Owned by City - | RS-3 | 16 ENGLEWOOD | Verified | 5/24/1989 - |
| 20-17-128-008-0000 | 5830 S ADA ST | Owned by City - Owned by City - | M1-1 C2-2 | 16 WEST ENGLEWOOD 16 WEST ENGLEWOOD | Unverified - Unverified - | - |
| 20-18-223-042-0000 20-17-419-012-0000 | 5720 S ASHLAND AVE 6125 S CARPENTER ST | Owned by City - | RS-3 | 16 ENGLEWOOD | Unverified - | - |
| 20-17-321-040-0000 | 6134 S THROOP ST | Owned by City - | RS-3 | 16 WEST ENGLEWOOD | Unverified - | _ |
| 20-17-128-017-0000 | 1336 W 59TH ST | Owned by City - | C2-1 | 16 WEST ENGLEWOOD | Unverified - | - |
| 20-18-207-001-0000 | 1625 W GARFIELD BLVD | Owned by City - | B3-2 | 16 WEST ENGLEWOOD | Unverified - | - |
| 20-17-332-036-0000 | 1206 W 63RD ST | Owned by City - | C1-2 | 16 WEST ENGLEWOOD | Unverified - | - |
| 20-17-115-044-0000 | 5650 S RACINE AVE | Owned by City - | B1-1 | 16 WEST ENGLEWOOD | Unverified - | - |
| 20-17-116-011-0000 | 5725 S ASHLAND AVE | Owned by City - | PD 1142 | 16 WEST ENGLEWOOD | Unverified - | - |
| 20-17-410-039-0000 | 1044 W 61ST ST | Owned by City - | RS-3 | 16 ENGLEWOOD | Unverified - | - |
| 20-17-314-005-0000 20-07-426-014-0000 | 6011 S THROOP ST 5435 S WOLCOTT AVE | Owned by City - Owned by City - | RS-3 RS-3 | 16 WEST ENGLEWOOD 16 NEW CITY | Unverified - Unverified - | - |
| 20-07-420-014-0000 | 5242 S WINCHESTER AVE | Owned by City - | RS-3 | 16 NEW CITY | Unverified - | _ |
| 20-17-223-015-0000 | 5745 S GREEN ST | Owned by City - | RS-3 | 16 ENGLEWOOD | Unverified - | - |
| 20-17-211-032-0000 | 5624 S MORGAN ST | Owned by City - | RS-3 | 16 ENGLEWOOD | Unverified - | - |
| 20-17-212-008-0000 | 5621 S MORGAN ST | Owned by City - | RS-3 | 16 ENGLEWOOD | Unverified - | - |
| 20-07-420-011-0000 | 5357 S WOOD ST | Owned by City - | RS-3 | 16 NEW CITY | Verified | 7/3/2017 - |
| 20-19-313-017-0000 | 2214 W 69TH ST | Owned by City - | M1-1 | 16 CHICAGO LAWN | Unverified - | - |
| 20-19-402-039-0000 | 6740 S HONORE ST | Owned by City - | RS-3 | 16 WEST ENGLEWOOD | Unverified - | - |
| 20-20-402-009-0000 | 6723 S ABERDEEN ST | Owned by City - | RS-3 | 16 ENGLEWOOD | Unverified - | 7/5/2005 |
| 20-19-207-034-0000 20-20-309-002-0000 | 1619 W 63RD ST 6803 S JUSTINE ST | Owned by City - Owned by City - | C1-2 RS-3 | 16 WEST ENGLEWOOD 16 WEST ENGLEWOOD | Verified Unverified - | 7/5/2005 - |
| 20-20-410-004-0000 | 6807 S ABERDEEN ST | Owned by City - | RS-3 | 16 ENGLEWOOD | Unverified - | _ |
| 20-20-113-017-0000 | 6543 S JUSTINE ST | Owned by City - | RS-3 | 16 WEST ENGLEWOOD | Unverified - | - |
| 20-20-224-035-0000 | 1148 W MARQUETTE RD | Owned by City - | B3-1 | 16 ENGLEWOOD | Unverified - | - |
| 20-20-116-035-0000 | 1538 W MARQUETTE RD | Owned by City - | RS-3 | 16 WEST ENGLEWOOD | Unverified - | - |
| 20-20-201-051-0000 | 6316 S ABERDEEN ST | Owned by City - | RS-3 | 16 ENGLEWOOD | Unverified - | - |
| 20-20-202-004-0000 | 1051 W 63RD ST | Owned by City - | C1-2 | 16 ENGLEWOOD | Unverified - | - |
| 20-20-101-005-0000 | 1509 W 63RD ST | Owned by City - | B3-2 | 16 WEST ENGLEWOOD 16 WEST ENGLEWOOD | Unverified - Unverified - | - |
| 20-20-101-016-0000 | 6333 S JUSTINE ST | Owned by City - | RS-3 | | | - |
| 20-20-202-017-0000 20-20-202-025-0000 | 6343 S ABERDEEN ST 6322 S CARPENTER ST | Owned by City - Owned by City - | RS-3 RS-3 | 16 ENGLEWOOD 16 ENGLEWOOD | Unverified - Unverified - | - |
| 20-19-128-029-0000 | 6618 S SEELEY AVE | Owned by City - | RS-3 | 16 WEST ENGLEWOOD | Verified | 10/2/2016 - |
| 20-07-401-042-0000 | 5146 S WOLCOTT AVE | Owned by City - | RS-3 | 16 NEW CITY | Unverified - | , -, |
| 20-16-300-011-0000 | 5928 S HALSTED ST | Owned by City - | B2-2 | 16 ENGLEWOOD | Verified | 6/7/2005 - |
| 20-07-415-025-0000 | 5202 S ASHLAND AVE | Owned by City - | C1-2 | 16 NEW CITY | Unverified - | - |
| 20-16-300-023-0000 | 739 W 59TH ST | Owned by City - | B2-2 | 16 ENGLEWOOD | Unverified - | - |
| 20-16-300-021-0000 | 5965 S HALSTED ST | Owned by City - | B2-2 | 16 ENGLEWOOD | Verified | 5/21/2004 - |
| 20-17-407-032-0000 | 5950 S HALSTED ST | Owned by City - | B2-2 | 16 ENGLEWOOD | Unverified - | - |
| 20-16-300-013-0000 20-17-431-001-0000 | 5935 S HALSTED ST 6215 S GREEN ST | Owned by City - Owned by City - | B2-2 C1-3 | 16 ENGLEWOOD 16 ENGLEWOOD | Unverified - Unverified - | - |
| 20-17-431-001-0000 | 6215 S GREEN ST 611 W 61ST PL | Owned by City - | RS-3 | 16 ENGLEWOOD | Unverified - | - |
| | | Owned by City - | B2-2 | 16 ENGLEWOOD | Unverified - | - |
| 20-17-423-044-0000 | 6122 S HALSTED ST | , | B2-2 | 16 ENGLEWOOD | Unverified - | - |
| | 6122 S HALSTED ST 807 W 61ST ST | Owned by City - | | 16 ENGLEWOOD | | |
| 20-17-423-044-0000 | | Owned by City - Owned by City - | B2-2 | 10 LINGLEWOOD | Unverified - | - |
| 20-17-423-044-0000 20-17-423-065-0000 20-17-423-069-0000 20-16-315-090-0000 | 807 W 61ST ST 807 W 61ST ST 751 W 61ST ST | Owned by City - Owned by City - | B2-2 | 16 ENGLEWOOD | Unverified - | - |
| 20-17-423-044-0000 20-17-423-065-0000 20-17-423-069-0000 20-16-315-090-0000 20-17-421-022-0000 | 807 W 61ST ST 807 W 61ST ST 751 W 61ST ST 6106 S PEORIA ST | Owned by City - Owned by City - Owned by City - | B2-2 RS-3 | 16 ENGLEWOOD 16 ENGLEWOOD | Unverified - Unverified - | - - - |
| 20-17-423-044-0000 20-17-423-065-0000 20-17-423-069-0000 20-16-315-090-0000 20-17-421-022-0000 20-16-315-087-0000 | 807 W 61ST ST 807 W 61ST ST 751 W 61ST ST 6106 S PEORIA ST 751 W 61ST ST | Owned by City - Owned by City - Owned by City - Owned by City - | B2-2 RS-3 B2-2 | 16 ENGLEWOOD 16 ENGLEWOOD 16 ENGLEWOOD | Unverified - Unverified - Unverified - | - - - - |
| 20-17-423-044-0000 20-17-423-065-0000 20-17-423-069-0000 20-16-315-090-0000 20-17-421-022-0000 20-16-315-087-0000 20-17-323-004-0000 | 807 W 61ST ST 807 W 61ST ST 751 W 61ST ST 6106 S PEORIA ST 751 W 61ST ST 6149 S THROOP ST | Owned by City - Owned by City - Owned by City - Owned by City - Owned by City Y | B2-2 RS-3 B2-2 RS-3 | 16 ENGLEWOOD 16 ENGLEWOOD 16 ENGLEWOOD 16 WEST ENGLEWOOD | Unverified - Unverified - Unverified - Partially Verified - | - - - - 4 for food |
| 20-17-423-044-0000 20-17-423-065-0000 20-17-423-069-0000 20-16-315-090-0000 20-17-421-022-0000 20-16-315-087-0000 20-17-323-004-0000 20-17-229-029-0000 | 807 W 615T ST 807 W 615T ST 751 W 615T ST 6106 S PEORIA ST 751 W 615T ST 6149 S THROOP ST 924 W 59TH ST | Owned by City - Owned by City - Owned by City - Owned by City - Owned by City Y Owned by City - | B2-2 RS-3 B2-2 RS-3 B3-1 | 16 ENGLEWOOD 16 ENGLEWOOD 16 ENGLEWOOD 16 WEST ENGLEWOOD 16 ENGLEWOOD | Unverified - Unverified - Unverified - Partially Verified - Verified | - - - - 4/25/2006 - |
| 20-17-423-044-0000 20-17-423-065-0000 20-17-423-069-0000 20-16-315-090-0000 20-17-421-022-0000 20-16-315-087-0000 20-17-323-004-0000 20-17-229-029-0000 20-16-309-034-0000 | 807 W 61ST ST 807 W 61ST ST 751 W 61ST ST 6106 S PEORIA ST 751 W 61ST ST 6149 S THROOP ST 924 W 59TH ST 6032 S WALLACE ST | Owned by City - | B2-2 RS-3 B2-2 RS-3 B3-1 RS-3 | 16 ENGLEWOOD 16 ENGLEWOOD 16 WEST ENGLEWOOD 16 ENGLEWOOD 16 ENGLEWOOD 16 ENGLEWOOD | Unverified - Unverified - Unverified - Partially Verified - Verified Partially Verified - | - |
| 20-17-423-044-0000 20-17-423-055-0000 20-17-423-065-0000 20-16-315-090-0000 20-17-421-022-0000 20-17-323-004-0000 20-17-323-004-0000 20-17-229-029-0000 20-16-309-034-0000 20-17-129-013-0000 | 807 W 615T ST 807 W 615T ST 751 W 615T ST 6106 S PEORIA ST 751 W 615T ST 6149 S THROOP ST 924 W 59TH ST 6032 S WALLACE ST 5842 S THROOP ST | Owned by City - Owned by City Y Owned by City - Owned by City - Owned by City - | B2-2 RS-3 B2-2 RS-3 B3-1 | 16 ENGLEWOOD 16 ENGLEWOOD 16 ENGLEWOOD 16 WEST ENGLEWOOD 16 ENGLEWOOD 16 ENGLEWOOD 16 WEST ENGLEWOOD | Unverified - Unverified - Unverified - Partially Verified - Verified - Verified - Verified | 4/25/2006 - 5/13/1999 - |
| 20-17-423-044-0000 20-17-423-065-0000 20-17-423-069-0000 20-16-315-090-0000 20-17-421-022-0000 20-16-315-087-0000 20-17-323-004-0000 20-17-229-029-0000 20-16-309-034-0000 | 807 W 61ST ST 807 W 61ST ST 751 W 61ST ST 6106 S PEORIA ST 751 W 61ST ST 6149 S THROOP ST 924 W 59TH ST 6032 S WALLACE ST | Owned by City - | B2-2 RS-3 B2-2 RS-3 B3-1 RS-3 M1-1 | 16 ENGLEWOOD 16 ENGLEWOOD 16 WEST ENGLEWOOD 16 ENGLEWOOD 16 ENGLEWOOD 16 ENGLEWOOD | Unverified - Unverified - Unverified - Partially Verified - Verified Partially Verified - | - |
| 20-17-423-044-0000 20-17-423-065-0000 20-17-423-069-0000 20-16-315-090-0000 20-16-315-090-0000 20-16-315-087-0000 20-17-323-004-0000 20-16-309-034-0000 20-16-309-034-0000 20-17-129-013-0000 20-16-318-010-0000 | 807 W 615T ST 807 W 615T ST 751 W 615T ST 6106 S PEORIA ST 751 W 615T ST 6149 S THROOP ST 924 W 59TH ST 6032 S WALLACE ST 5842 S THROOP ST 725 W 615T PL | Owned by City | B2-2 RS-3 B2-2 RS-3 B3-1 RS-3 M1-1 RS-3 | 16 ENGLEWOOD 16 ENGLEWOOD 16 ENGLEWOOD 16 WEST ENGLEWOOD 16 ENGLEWOOD 16 ENGLEWOOD 16 WEST ENGLEWOOD 16 WEST ENGLEWOOD | Unverified - Unverified - Unverified - Partially Verified - Verified Partially Verified - Verified Partially Verified - | - |

| 20-17-329-026-0000 | 6220 S ADA ST | Owned by City - | RT-4 | 16 WEST ENGLEWOOD | Verified | 11/9/1989 - |
|--------------------------------------------------------------------------------------|----------------------------------------------------------|-------------------------------------------------|----------------------|-------------------------------------------------------------|--------------------------|---------------------------------------|
| 20-19-128-022-0000 | 6657 S HOYNE AVE | Owned by City - | RS-3 | 16 WEST ENGLEWOOD | Verified | 7/31/1992 - |
| 20-17-401-012-0000 | 5913 S MAY ST | Owned by City - | B3-1 | 16 ENGLEWOOD | Verified | 3/25/1976 - |
| 20-17-304-017-0000 | 5931 S LOOMIS BLVD | Owned by City - | RS-3 | 16 WEST ENGLEWOOD | Verified | 9/27/1994 - |
| 20-17-128-014-0000 | 1346 W 59TH ST | Owned by City - | M1-1 | 16 WEST ENGLEWOOD | Unverified | |
| 20-17-417-034-0000 | 6146 S ABERDEEN ST | Owned by City - | RS-3 | 16 ENGLEWOOD | Unverified | |
| 20-17-229-017-0000 | 5808 S PEORIA ST | Owned by City - | RS-3 | 16 ENGLEWOOD | Unverified | |
| 20-17-105-024-0000 | 5524 S THROOP ST | Owned by City - | RS-3 | 16 WEST ENGLEWOOD | Unverified | |
| 20-17-109-025-0000 | 5606 S LAFLIN ST | Owned by City - | RS-3 | 16 WEST ENGLEWOOD | Unverified | |
| 20-17-408-001-0000 | 6001 S RACINE AVE | Owned by City - | B1-1 | 16 ENGLEWOOD | Unverified | |
| 20-17-307-037-0000 | 5942 S RACINE AVE | Owned by City - | C1-1 | 16 WEST ENGLEWOOD | Unverified | |
| 20-17-130-019-0000 | 5835 S THROOP ST | Owned by City - | M1-1 | 16 WEST ENGLEWOOD | Unverified | |
| 20-17-130-034-0000 | 1238 W 59TH ST | Owned by City - | M1-1 | 16 WEST ENGLEWOOD | Verified | 12/2/1996 - |
| 20-17-110-018-0000 | 5643 S LAFLIN ST | Owned by City - | RS-3 | 16 WEST ENGLEWOOD | Unverified | _ |
| 20-17-331-028-0000 | 6236 S ELIZABETH ST | Owned by City - | RS-3 | 16 WEST ENGLEWOOD | Unverified | _ |
| 20-17-313-006-0000 | 6047 S ADA ST | Owned by City - | RS-3 | 16 WEST ENGLEWOOD | Unverified | _ |
| 20-17-313-011-0000 | 6059 S ADA ST | Owned by City - | RS-3 | 16 WEST ENGLEWOOD | Unverified | _ |
| 20-17-118-020-0000 | 5751 S LAFLIN ST | Owned by City - | RS-3 | 16 WEST ENGLEWOOD | Unverified | _ |
| 20-17-122-003-0000 | 5709 S THROOP ST | Owned by City - | RS-3 | 16 WEST ENGLEWOOD | Unverified | _ |
| 20-17-122-018-0000 | 5741 S THROOP ST | Owned by City - | RS-3 | 16 WEST ENGLEWOOD | Unverified | _ |
| 20-07-421-043-0000 | 5346 S PAULINA ST | Owned by City - | RS-3 | 16 NEW CITY | Unverified | _ |
| 20-07-425-032-0000 | 5432 S WOLCOTT AVE | Owned by City - | RS-3 | 16 NEW CITY | Unverified | _ |
| 20-07-409-015-0000 | 5235 S WINCHESTER AVE | Owned by City - | RS-3 | 16 NEW CITY | Unverified | _ |
| 20-07-412-012-0000 | 5229 S WOOD ST | Owned by City - | RS-3 | 16 NEW CITY | Unverified | _ |
| 20-08-308-003-0000 | 5204 S ASHLAND AVE | Owned by City - | C1-2 | 16 NEW CITY | Unverified | _ |
| 20-17-227-012-0000 | 5835 S CARPENTER ST | Owned by City - | RS-3 | 16 ENGLEWOOD | Unverified | _ |
| 20-17-208-008-0000 | 5619 S RACINE AVE | Owned by City - | B3-2 | 16 ENGLEWOOD | Unverified | |
| 20-17-203-003-0000 | 5626 S MORGAN ST | Owned by City - | RS-3 | 16 ENGLEWOOD | Unverified | |
| 20-17-217-033-0000 | 5721 S MAY ST | Owned by City - | RS-3 | 16 ENGLEWOOD | Unverified | |
| 20-19-404-030-0000 | 6752 S HERMITAGE AVE | Owned by City - | RS-3 | 16 WEST ENGLEWOOD | Unverified | |
| 20-20-104-011-0000 | 6330 S ADA ST | Owned by City - | RT-4 | 16 WEST ENGLEWOOD | Unverified | |
| 20-20-209-035-0000 | 6436 S ABERDEEN ST | | RS-3 | 16 ENGLEWOOD | Unverified | |
| 20-20-209-035-0000 | 6710 S MARSHFIELD AVE | Owned by City - Owned by City - | RS-3 | 16 WEST ENGLEWOOD | Unverified | - |
| 20-19-406-027-0000 | 6533 S MAY ST | Owned by City - | RS-3 | 16 ENGLEWOOD | Unverified | - |
| | 6939 S JUSTINE ST | | | 16 WEST ENGLEWOOD | | - |
| 20-20-317-019-0000 20-20-113-023-0000 | | Owned by City - | RS-3 | | Unverified | - |
| | 6500 S LAFLIN ST 6324 S HOYNE AVE | Owned by City - Owned by City - | RS-3 | 16 WEST ENGLEWOOD | Unverified | - |
| 20-19-105-031-0000 | | | RS-3 | 16 WEST ENGLEWOOD | Unverified Unverified | - |
| 20-20-224-034-0000 | 1151 W MARQUETTE RD | Owned by City - | B3-1 | 16 ENGLEWOOD | | - |
| 20-20-301-026-0000 | 6753 S JUSTINE ST | Owned by City - | RS-3 | 16 WEST ENGLEWOOD | Unverified | - |
| 20-20-303-023-0000 | 6747 S BISHOP ST | Owned by City - | RS-3 | 16 WEST ENGLEWOOD | Unverified | - |
| 20-20-202-010-0000 | 6318 S ABERDEEN ST | Owned by City - | RS-3 | 16 ENGLEWOOD | Unverified | - |
| 20-07-403-014-0000 | 5123 S HONORE ST | Owned by City - | RS-3 | 16 NEW CITY | Unverified | - |
| 20-16-309-035-0000 | 6034 S WALLACE ST | Owned by City - | RS-3 | 16 ENGLEWOOD | Unverified | - |
| 20-17-405-041-0000 | 5946 S PEORIA ST | Owned by City - | RS-3 | 16 ENGLEWOOD | Unverified | - |
| 20-17-407-026-0000 | 5926 S HALSTED ST | Owned by City - | B2-2 | 16 ENGLEWOOD | Unverified | - |
| 20-17-407-028-0000 | 5940 S HALSTED ST | Owned by City - | B2-2 | 16 ENGLEWOOD | Unverified | - |
| 20-17-230-015-0000 | 5800 S ADA ST | Owned by City - | M1-1 | 16 WEST ENGLEWOOD | Partially Verified | - |
| 20-17-423-050-0000 | 6134 S HALSTED ST | Owned by City - | B2-2 | 16 ENGLEWOOD | Unverified | - |
| 20-17-423-054-0000 | 806 W 63RD ST | Owned by City - | PD 1227 | 16 ENGLEWOOD | Unverified | - |
| 20-17-407-023-0000 | 5916 S HALSTED ST | Owned by City - | B2-2 | 16 ENGLEWOOD | Unverified | - |
| 20-17-407-021-0000 | 5910 S HALSTED ST | Owned by City - | B2-2 | 16 ENGLEWOOD | Unverified | - |
| 20-17-415-007-0000 | 6031 S GREEN ST | Owned by City - | RS-3 | 16 ENGLEWOOD | Unverified | |
| 20-16-307-011-0000 | 729 W 60TH ST | Owned by City - | RS-3 | 16 ENGLEWOOD | Unverified | |
| 20-17-407-033-0000 | 5954 S HALSTED ST | Owned by City - | B2-2 | 16 ENGLEWOOD | Unverified | |
| 20-16-300-017-0000 | 5945 S HALSTED ST | Owned by City - | B2-2 | 16 ENGLEWOOD | Unverified | |
| 20-16-300-012-0000 | 5933 S HALSTED ST | Owned by City - | B2-2 | 16 ENGLEWOOD | Verified | 8/16/2005 - |
| 20-16-321-043-0000 | 649 W 62ND ST | Owned by City - | RS-3 | 16 ENGLEWOOD | Unverified | |
| 20-17-423-055-0000 | 806 W 63RD ST | Owned by City - | PD 1227 | 16 ENGLEWOOD | Unverified | |
| 20-17-423-045-0000 | 6124 S HALSTED ST | Owned by City - | B2-2 | 16 ENGLEWOOD | Unverified | |
| 20-17-423-062-0000 | 6114 S HALSTED ST | Owned by City - | B2-2 | 16 ENGLEWOOD | Unverified | |
| 20-16-315-095-0000 | 6111 S HALSTED ST | Owned by City - | B2-2 | 16 ENGLEWOOD | Unverified | |
| 20-17-415-030-0000 | 6048 S HALSTED ST | Owned by City - | B2-2 | 16 ENGLEWOOD | Unverified | |
| 20-07-322-003-0000 | 5407 S HOYNE AVE | Owned by City - | RS-3 | 16 NEW CITY | Unverified | |
| 20-07-404-010-0000 | 1733 W 51ST ST | Owned by City - | B3-1 | 16 NEW CITY | Verified | 11/21/1998 - |
| 20-17-424-004-0000 | 6213 S RACINE AVE | Owned by City - | C1-1 | 16 ENGLEWOOD | Verified | 9/23/1997 - |
| 20-17-116-002-0000 | 5705 S ASHLAND AVE | Owned by City - | C2-2 | 16 WEST ENGLEWOOD | Verified | 10/19/1999 - |
| 20-16-307-004-0000 | 6023 S HALSTED ST | Owned by City - | B2-2 | 16 ENGLEWOOD | Partially Verified | |
| 20-17-123-043-0000 | 5754 S RACINE AVE | Owned by City - | B1-1 | 16 WEST ENGLEWOOD | Verified | 6/26/2002 - |
| 20-20-214-006-0000 | 6417 S PEORIA ST | Owned by City - | RT-4 | 16 ENGLEWOOD | Partially Verified | |
| 20-16-321-049-0000 | 629 W 62ND ST | Owned by City - | RS-3 | 16 ENGLEWOOD | Partially Verified | |
| 20-16-318-094-0000 | 6141 S HALSTED ST | Owned by City - | C1-2 | 16 ENGLEWOOD | Partially Verified | |
| 20-16-318-063-0000 | 600 W 62ND ST | Owned by City - | RS-3 | 16 ENGLEWOOD | Partially Verified | |
| 20-07-403-034-0000 | 5130 S WOOD ST | Owned by City - | RS-3 | 16 NEW CITY | Verified | 2/23/2016 - |
| 20-16-318-013-0000 | 725 W 61ST PL | Owned by City - | RS-3 | 16 ENGLEWOOD | | |
| 20-17-421-001-0000 | 6101 S SANGAMON ST | Owned by City - | RS-3 | 16 ENGLEWOOD | | |
| 20-17-414-015-0000 | 6035 S PEORIA ST | Owned by City - | RS-3 | 16 ENGLEWOOD | | |
| 20-17-324-007-0000 | 6153 S ELIZABETH ST | Owned by City - | RS-3 | 16 WEST ENGLEWOOD | Verified | 3/12/1982 - |
| 20-17-123-027-0000 | 5704 S RACINE AVE | Owned by City - | B1-1 | 16 WEST ENGLEWOOD | Unverified | |
| 20-17-125-011-0000 | 5843 S JUSTINE ST | Owned by City - | M1-1 | 16 WEST ENGLEWOOD | Unverified | |
| 20-17-128-013-0000 | 1348 W 59TH ST | Owned by City - | M1-1 | 16 WEST ENGLEWOOD | Unverified | |
| 20-17-418-013-0000 | 6121 S ABERDEEN ST | Owned by City - | RS-3 | 16 ENGLEWOOD | Unverified | |
| 20-17-418-021-0000 | 6143 S ABERDEEN ST | Owned by City - | RS-3 | 16 ENGLEWOOD | Unverified | |
| 20-17-102-036-0000 | 1457 W GARFIELD BLVD | Owned by City - | RT-4 | 16 WEST ENGLEWOOD | Unverified | |
| 20-17-321-048-0000 | 6152 S THROOP ST | Owned by City - | RS-3 | 16 WEST ENGLEWOOD | Unverified | |
| 20-17-109-015-0000 | 5639 S JUSTINE ST | Owned by City - | RS-3 | 16 WEST ENGLEWOOD | Unverified | |
| 20-17-307-035-0000 | 5938 S RACINE AVE | Owned by City - | C1-1 | 16 WEST ENGLEWOOD | Unverified | |
| 20-17-114-001-0000 | 5601 S THROOP ST | Owned by City - | RS-3 | 16 WEST ENGLEWOOD | Unverified | |
| 20-17-426-004-0000 | 6209 S ABERDEEN ST | Owned by City - | RS-3 | 16 ENGLEWOOD | Unverified | |
| 20-18-400-027-0000 | 5914 S WINCHESTER AVE | Owned by City - | RS-3 | 16 WEST ENGLEWOOD | Unverified | |
| 20-17-116-012-0000 | 5737 S ASHLAND AVE | Owned by City - | PD 1142 | 16 WEST ENGLEWOOD | Unverified | |
| 20-17-400-027-0000 | 5955 S RACINE AVE | Owned by City - | RS-3 | 16 ENGLEWOOD | Unverified | |
| 20-17-401-007-0000 | 1111 W 59TH ST | Owned by City - | B3-1 | 16 ENGLEWOOD | Unverified | |
| 20-07-425-011-0000 | 5429 S WINCHESTER AVE | Owned by City - | RS-3 | 16 NEW CITY | Unverified | |
| 20-17-209-014-0000 | 5633 S MAY ST | Owned by City - | RS-3 | 16 ENGLEWOOD | Unverified | |
| 20-07-401-039-0000 | 5140 S WOLCOTT AVE | Owned by City - | RS-3 | 16 NEW CITY | Verified | 9/21/2017 - |
| | 2038 W 68TH PL | Owned by City - | RS-2 | 16 WEST ENGLEWOOD | Unverified | |
| 20-19-316-029-0000 | | | RS-3 | 16 WEST ENGLEWOOD | Unverified | |
| 20-19-316-029-0000 20-19-401-018-0000 | 6735 S WINCHESTER AVE | Owned by City - | | | | |
| | 6735 S WINCHESTER AVE 6810 S JUSTINE ST | Owned by City - Owned by City - | RS-3 | 16 WEST ENGLEWOOD | Unverified | |
| 20-19-401-018-0000 | | | | | Unverified Unverified | - - |
| 20-19-401-018-0000 20-20-308-019-0000 20-20-107-001-0000 20-20-316-040-0000 | 6810 S JUSTINE ST 1225 W 63RD ST 6950 S JUSTINE ST | Owned by City - Owned by City - Owned by City - | RS-3 C1-2 RS-3 | 16 WEST ENGLEWOOD 16 WEST ENGLEWOOD 16 WEST ENGLEWOOD | Unverified Unverified | - - - |
| 20-19-401-018-0000 20-20-308-019-0000 20-20-107-001-0000 | 6810 S JUSTINE ST 1225 W 63RD ST | Owned by City - Owned by City - | RS-3 C1-2 | 16 WEST ENGLEWOOD 16 WEST ENGLEWOOD | Unverified | · · · · · · · · · · · · · · · · · · · |

| 20-19-106-025-0000 | 6351 S HOYNE AVE | Owned by City - | RS-3 | 16 WEST ENGLEWOOD | Unverified - | - |
|------------------------------------------|----------------------------------------|------------------------------------|--------------|-------------------------------------|------------------------------|----------------------------|
| 20-20-225-038-0000 | 1122 W MARQUETTE RD | Owned by City - | RS-3 | 16 ENGLEWOOD | Unverified - | - |
| 20-20-101-003-0000 | 1515 W 63RD ST | Owned by City - | B3-2 | 16 WEST ENGLEWOOD | Unverified - | - |
| 20-17-221-025-0000 | 5716 S PEORIA ST | Owned by City - | RS-3 | 16 ENGLEWOOD | Partially Verified - | - |
| 20-07-303-012-0000 | 2029 W 51ST ST | Owned by City - | B3-1 | 16 NEW CITY | Verified | 4/20/1995 - |
| 20-07-323-003-0000 | 5407 S SEELEY AVE | Owned by City - | RS-3 | 16 NEW CITY | Unverified - | - |
| 20-16-318-008-0000 | 725 W 61ST PL | Owned by City - | RS-3 | 16 ENGLEWOOD | Unverified - | - |
| 20-07-416-022-0000 | 5355 S DAMEN AVE | Owned by City - | RS-3 | 16 NEW CITY | Unverified - | - |
| 20-16-300-009-0000 | 5919 S HALSTED ST | Owned by City - | B2-2 | 16 ENGLEWOOD | Unverified - | - |
| 20-17-404-003-0000 | 949 W 59TH ST | Owned by City - | B3-1 | 16 ENGLEWOOD | Unverified - | - |
| 20-17-404-007-0000 | 941 W 59TH ST | Owned by City - | B3-1 | 16 ENGLEWOOD | Unverified - | - |
| 20-16-307-026-0000 | 718 W 60TH PL | Owned by City - | RS-3 | 16 ENGLEWOOD | Unverified - | - |
| 20-17-414-002-0000 | 6003 S PEORIA ST | Owned by City - | RS-3 | 16 ENGLEWOOD | Unverified - | - |
| 20-20-214-008-0000 | 6423 S PEORIA ST | Owned by City - | RT-4 | 16 ENGLEWOOD | Unverified - | - |
| 20-20-204-030-0000 | 6332 S SANGAMON ST | Owned by City - | RT-4 | 16 ENGLEWOOD | Unverified - | - |
| 20-16-321-090-0000 | 610 W ENGLEWOOD AVE | Owned by City - | RS-3 | 16 ENGLEWOOD | Unverified - | - |
| 20-16-318-076-0000 | 618 W 62ND ST | Owned by City - | RS-3 | 16 ENGLEWOOD | Unverified - | - |
| 20-16-318-027-0000 | 715 W 61ST PL | Owned by City - | RS-3 | 16 ENGLEWOOD | Verified | 5/27/1975 - |
| 20-16-315-103-0000 | 6119 S HALSTED ST | Owned by City - | B2-2 | 16 ENGLEWOOD | Unverified - | - |
| 20-16-315-099-0000 | 751 W 61ST ST | Owned by City - | B2-2 | 16 ENGLEWOOD | Unverified - | - |
| 20-16-315-068-0000 | 622 W 61ST PL | Owned by City - | RS-3 | 16 ENGLEWOOD | Unverified - | - |
| 20-16-308-002-0000 | 6035 S HALSTED ST | Owned by City - | B2-2 | 16 ENGLEWOOD | Unverified - | - |
| 20-16-309-030-0000 | 638 W 61ST ST | Owned by City - | RS-3 | 16 ENGLEWOOD | Unverified - | - |
| 20-07-303-037-0000 | 2020 W 51ST PL | Owned by City - | RS-3 | 16 NEW CITY | Unverified - | |
| 20-07-306-020-0000 | 5134 S DAMEN AVE | Owned by City - | B3-1 | 16 NEW CITY | Verified | 7/29/1997 - |
| 20-17-414-010-0000 | 6023 S PEORIA ST | Owned by City - | RS-3 | 16 ENGLEWOOD | Partially Verified - | |
| 20-17-303-031-0000 | 5952 S LOOMIS BLVD | Owned by City - | RS-3 | 16 WEST ENGLEWOOD | Verified | 9/5/2006 - |
| 20-16-321-054-0000 | 615 W 62ND ST | Owned by City - | RS-3 | 16 ENGLEWOOD | Partially Verified - | - |
| 20-16-318-083-0000 | 6125 S HALSTED ST | Owned by City - | B2-2 | 16 ENGLEWOOD | Partially Verified - | - |
| 20-17-423-053-0000 | 806 W 63RD ST | Owned by City - | PD 1227 | 16 ENGLEWOOD | Partially Verified - | - |
| 20-16-318-019-0000 | 725 W 61ST PL | Owned by City - | RS-3 | 16 ENGLEWOOD | Partially Verified - | - |
| 20-16-315-005-0000 | 641 W 61ST ST | Owned by City - | RS-3 | 16 ENGLEWOOD | Partially Verified - | - |
| 20-16-315-040-0000 20-17-415-038-0000 | 601 W 61ST ST | Owned by City - | RS-3 | 16 ENGLEWOOD | Partially Verified - | 2/47/4070 |
| | 6056 S HALSTED ST | Owned by City - | B2-2 | 16 ENGLEWOOD | Verified | 2/17/1970 - |
| 20-18-300-005-0000 20-17-203-024-0000 | 5927 S WESTERN AVE | Owned by City - Owned by City - | M2-2 | 16 CHICAGO LAWN | Verified | 5/28/1998 - 1/31/2013 - |
| | 5526 S MORGAN ST | , , | RS-3 C1-2 | 16 ENGLEWOOD | Verified | |
| 20-17-424-038-0000 | 1138 W 63RD ST 2148 W 51ST PL | Owned by City - | | 16 ENGLEWOOD | Verified | 6/2/2000 - |
| 20-07-302-024-0000 20-17-128-007-0000 | 5845 S LOOMIS BLVD | Owned by City - Owned by City - | RS-3 M1-1 | 16 NEW CITY 16 WEST ENGLEWOOD | Unverified - Unverified - | - |
| 20-17-128-007-0000 | 6206 S LAFLIN ST | Owned by City - | RS-3 | 16 WEST ENGLEWOOD | Unverified - | |
| 20-17-326-039-0000 | 1500 W 63RD ST | Owned by City - | B3-2 | 16 WEST ENGLEWOOD | Unverified - | - |
| 20-17-320-033-0000 | 5520 S MAY ST | Owned by City - | RS-3 | 16 ENGLEWOOD | Unverified - | - |
| 20-17-332-031-0000 | 1218 W 63RD ST | Owned by City - | C1-2 | 16 WEST ENGLEWOOD | Unverified - | |
| 20-17-400-004-0000 | 1149 W 59TH ST | Owned by City - | B3-1 | 16 ENGLEWOOD | Unverified - | |
| 20-18-400-028-0000 | 5916 S WINCHESTER AVE | Owned by City - | RS-3 | 16 WEST ENGLEWOOD | Unverified - | |
| 20-17-116-004-0000 | 5715 S ASHLAND AVE | Owned by City - | PD 1142 | 16 WEST ENGLEWOOD | Unverified - | |
| 20-17-116-010-0000 | 5733 S ASHLAND AVE | Owned by City - | PD 1142 | 16 WEST ENGLEWOOD | Unverified - | _ |
| 20-17-313-010-0000 | 6057 S ADA ST | Owned by City - | RS-3 | 16 WEST ENGLEWOOD | Unverified - | _ |
| 20-17-315-042-0000 | 6054 S RACINE AVE | Owned by City - | B1-1 | 16 WEST ENGLEWOOD | Unverified - | - |
| 20-18-214-017-0000 | 5643 S PAULINA ST | Owned by City - | RS-3 | 16 WEST ENGLEWOOD | Unverified - | _ |
| 20-17-401-003-0000 | 1119 W 59TH ST | Owned by City - | B3-1 | 16 ENGLEWOOD | Unverified - | - |
| 20-17-402-027-0000 | 5957 S ABERDEEN ST | Owned by City - | RS-3 | 16 ENGLEWOOD | Unverified - | _ |
| 20-17-403-006-0000 | 1007 W 59TH ST | Owned by City - | B3-1 | 16 ENGLEWOOD | Unverified - | _ |
| 20-17-116-026-0000 | 5716 S JUSTINE ST | Owned by City - | RS-3 | 16 WEST ENGLEWOOD | Unverified - | _ |
| 20-07-419-002-0000 | 5303 S HONORE ST | Owned by City - | RS-3 | 16 NEW CITY | Unverified - | _ |
| 20-08-308-004-0000 | 5207 S ASHLAND AVE | Owned by City - | C1-2 | 16 NEW CITY | Unverified - | - |
| 20-17-208-001-0000 | 5601 S RACINE AVE | Owned by City - | B3-2 | 16 ENGLEWOOD | Unverified - | |
| 20-17-208-022-0000 | 5653 S RACINE AVE | Owned by City - | RS-3 | 16 ENGLEWOOD | Unverified - | |
| 20-17-211-034-0000 | 5628 S MORGAN ST | Owned by City - | RS-3 | 16 ENGLEWOOD | Unverified - | - |
| 20-17-213-015-0000 | 5645 S SANGAMON ST | Owned by City - | RS-3 | 16 ENGLEWOOD | Unverified - | - |
| 20-08-301-007-0000 | 1511 W 51ST ST | Owned by City - | B3-2 | 16 NEW CITY | Unverified - | - |
| 20-19-313-007-0000 | 6815 S BELL AVE | Owned by City - | M1-1 | 16 CHICAGO LAWN | Unverified - | - |
| 20-19-316-015-0000 | 2021 W 68TH ST | Owned by City - | RS-2 | 16 WEST ENGLEWOOD | Unverified - | - |
| 20-19-400-032-0000 | 6724 S WINCHESTER AVE | Owned by City - | RS-3 | 16 WEST ENGLEWOOD | Unverified - | - |
| 20-19-400-034-0000 | 6730 S WINCHESTER AVE | Owned by City - | RS-3 | 16 WEST ENGLEWOOD | Unverified - | - |
| 20-19-401-006-0000 | 1909 W MARQUETTE RD | Owned by City - | RS-3 | 16 WEST ENGLEWOOD | Unverified - | - |
| 20-19-401-047-0000 | 1913 W MARQUETTE RD | Owned by City - | RS-3 | 16 WEST ENGLEWOOD | Unverified - | - |
| 20-20-401-029-0000 | 6715 S ABERDEEN ST | Owned by City - | RS-3 | 16 ENGLEWOOD | Unverified - | = |
| 20-20-102-013-0000 | 6321 S LAFLIN ST | Owned by City - | RS-3 | 16 WEST ENGLEWOOD | Unverified - | = |
| 20-20-105-001-0000 | 1323 W 63RD ST | Owned by City - | C1-2 | 16 WEST ENGLEWOOD | Unverified - | - |
| 20-20-105-004-0000 | 1315 W 63RD ST | Owned by City - | C1-2 | 16 WEST ENGLEWOOD | Unverified - | - |
| 20-20-105-030-0000 | 1301 W 63RD ST | Owned by City - | C1-2 | 16 WEST ENGLEWOOD | Unverified - | - |
| 20-20-211-001-0000 | 6401 S CARPENTER ST | Owned by City - | RS-3 | 16 ENGLEWOOD | Unverified - | = |
| 20-20-217-016-0000 | 6537 S MAY ST 6601 S ASHLAND AVE | Owned by City - | RS-3 | 16 ENGLEWOOD 16 WEST ENGLEWOOD | Unverified - Unverified - | - |
| 20-20-116-001-0000 20-20-116-006-0000 | 6627 S ASHLAND AVE | Owned by City - | B3-2 B3-2 | 16 WEST ENGLEWOOD | Unverified - | - |
| | | Owned by City - Owned by City - | RS-3 | | | - |
| 20-19-112-029-0000 20-20-302-033-0000 | 6416 S HOYNE AVE 6726 S BISHOP ST | | RS-3 RS-3 | 16 WEST ENGLEWOOD 16 WEST ENGLEWOOD | Unverified - Unverified - | - |
| 20-20-302-033-0000 | 1053 W 63RD ST | Owned by City - Owned by City - | RS-3 C1-2 | 16 ENGLEWOOD | Unverified - | - |
| 20-20-202-003-0000 | 5610 S ADA ST | Owned by City - | RS-3 | 16 WEST ENGLEWOOD | Verified - | 9/30/2015 - |
| 20-07-408-010-0000 | 5223 S DAMEN AVE | Owned by City - | RS-3 | 16 NEW CITY | Unverified - | 3/30/2013 - |
| 20-17-406-035-0000 | 5930 S GREEN ST | Owned by City - | RS-3 | 16 ENGLEWOOD | Unverified - | - |
| | | | | | | - |
| 20-16-308-033-0000 20-07-415-037-0000 | 6044 S UNION AVE 5238 S ASHLAND AVE | Owned by City - Owned by City - | RS-3 C1-2 | 16 ENGLEWOOD 16 NEW CITY | Unverified - Unverified - | - |
| 20-07-416-014-0000 | 5337 S DAMEN AVE | Owned by City - | C1-2 RS-3 | 16 NEW CITY | Unverified - | - |
| 20-07-416-014-0000 | 5326 S WINCHESTER AVE | Owned by City - | RS-3 | 16 NEW CITY | Unverified - | - |
| 20-07-410-032-0000 | 5137 S PAULINA ST | Owned by City - | RS-3 | 16 NEW CITY | Unverified - | - |
| 20-17-424-039-0000 | 1134 W 63RD ST | Owned by City - | C1-2 | 16 ENGLEWOOD | Verified | 9/27/1991 - |
| 20-17-415-035-0000 | 6039 S GREEN ST | Owned by City - | RS-3 | 16 ENGLEWOOD | Unverified - | -, -, -, - |
| 20-17-407-024-0000 | 5918 S HALSTED ST | Owned by City - | B2-2 | 16 ENGLEWOOD | Unverified - | = |
| 20-17-423-071-0000 | 807 W 61ST ST | Owned by City - | B2-2 | 16 ENGLEWOOD | Unverified - | = |
| 20-17-410-008-0000 | 6027 S ABERDEEN ST | Owned by City - | RS-3 | 16 ENGLEWOOD | Partially Verified - | - |
| 20-17-431-004-0000 | 6221 S GREEN ST | Owned by City - | C1-3 | 16 ENGLEWOOD | Unverified - | = |
| 20-17-406-005-0000 | 5911 S PEORIA ST | Owned by City - | RS-3 | 16 ENGLEWOOD | Unverified - | = |
| 20-16-307-025-0000 | 722 W 60TH PL | Owned by City - | RS-3 | 16 ENGLEWOOD | Unverified - | - |
| 20-16-300-040-0000 | 740 W 60TH ST | Owned by City - | B2-2 | 16 ENGLEWOOD | Unverified - | - |
| 20-16-300-014-0000 | 5937 S HALSTED ST | Owned by City - | B2-2 | 16 ENGLEWOOD | Unverified - | - |
| | | | RS-3 | 16 ENGLEWOOD | Unverified - | _ |
| 20-17-405-035-0000 | 5930 S PEORIA ST | Owned by City - | 173-3 | 10 LINGLEWOOD | Olivernicu | |
| 20-17-405-035-0000 20-19-406-014-0000 | 5930 S PEORIA ST 6727 S PAULINA ST | Owned by City - Owned by City - | RS-3 | 16 WEST ENGLEWOOD | Unverified - | - |
| | | | | | | - - |
| 20-19-406-014-0000 | 6727 S PAULINA ST | Owned by City - | RS-3 | 16 WEST ENGLEWOOD | Unverified - | - - - |

| 20-17-423-043-0000 | 6120 S HALSTED ST | Owned by City - | B2-2 | 16 ENGLEWOOD | Unverified | - |
|--------------------|-----------------------|-----------------|---------|-------------------|--------------------|---------------|
| 20-17-423-042-0000 | 6118 S HALSTED ST | Owned by City - | B2-2 | 16 ENGLEWOOD | Unverified | |
| 20-16-315-102-0000 | 6117 S HALSTED ST | Owned by City - | B2-2 | 16 ENGLEWOOD | Unverified | |
| 20-16-315-089-0000 | 751 W 61ST ST | Owned by City - | B2-2 | 16 ENGLEWOOD | Unverified | _ |
| 20-07-308-038-0000 | 2019 W 52ND ST | Owned by City - | RS-3 | 16 NEW CITY | Unverified | _ |
| 20-17-218-038-0000 | 5736 S CARPENTER ST | Owned by City - | RS-3 | 16 ENGLEWOOD | Verified | 8/17/1992 - |
| 20-17-408-011-0000 | | | B1-1 | 16 ENGLEWOOD | Verified | |
| | 6029 S RACINE AVE | | | | | 5/19/2006 - |
| 20-17-430-005-0000 | 6204 S GREEN ST | Owned by City Y | C1-3 | 16 ENGLEWOOD | Unverified | - |
| 20-16-318-012-0000 | 725 W 61ST PL | Owned by City - | RS-3 | 16 ENGLEWOOD | Partially Verified | - |
| 20-16-318-021-0000 | 725 W 61ST PL | Owned by City - | RS-3 | 16 ENGLEWOOD | Partially Verified | - |
| 20-16-308-001-0000 | 6031 S HALSTED ST | Owned by City - | B2-2 | 16 ENGLEWOOD | Partially Verified | - |
| 20-16-300-007-0000 | 5915 S HALSTED ST | Owned by City - | B2-2 | 16 ENGLEWOOD | Partially Verified | - |
| 20-17-116-035-0000 | 5738 S JUSTINE ST | Owned by City - | RS-3 | 16 WEST ENGLEWOOD | Verified | 3/17/1988 - |
| 20-20-408-009-0000 | 6821 S RACINE AVE | Owned by City - | RS-3 | 16 ENGLEWOOD | Verified | 10/22/1979 - |
| 20-17-128-006-0000 | 5831 S LOOMIS BLVD | Owned by City - | M1-1 | 16 WEST ENGLEWOOD | Unverified | - |
| 20-17-128-012-0000 | 1350 W 59TH ST | Owned by City - | M1-1 | 16 WEST ENGLEWOOD | Unverified | |
| | | | | | Unverified | |
| 20-17-229-006-0000 | 5819 S SANGAMON ST | Owned by City - | RS-3 | 16 ENGLEWOOD | | - |
| 20-17-231-006-0000 | 5841 S GREEN ST | Owned by City - | M1-1 | 16 ENGLEWOOD | Unverified | - |
| 20-18-222-001-0000 | 5701 S PAULINA ST | Owned by City - | RS-3 | 16 WEST ENGLEWOOD | Unverified | - |
| 20-17-304-023-0000 | 5947 S LOOMIS BLVD | Owned by City - | RS-3 | 16 WEST ENGLEWOOD | Unverified | - |
| 20-17-321-034-0000 | 6120 S THROOP ST | Owned by City - | RS-3 | 16 WEST ENGLEWOOD | Unverified | - |
| 20-17-108-020-0000 | 5651 S ASHLAND AVE | Owned by City - | B3-2 | 16 WEST ENGLEWOOD | Unverified | - |
| 20-17-305-005-0000 | 1315 W 59TH ST | Owned by City - | C1-1 | 16 WEST ENGLEWOOD | Unverified | _ |
| 20-17-307-038-0000 | 5944 S RACINE AVE | Owned by City - | C1-1 | 16 WEST ENGLEWOOD | Unverified | _ |
| 20-17-311-006-0000 | 6002 S BISHOP ST | Owned by City - | RS-3 | 16 WEST ENGLEWOOD | Unverified | |
| | | | RS-3 | | | |
| 20-17-426-001-0000 | 6201 S ABERDEEN ST | Owned by City - | | 16 ENGLEWOOD | Unverified | - |
| 20-17-426-015-0000 | 6239 S ABERDEEN ST | Owned by City - | RS-3 | 16 ENGLEWOOD | Unverified | - |
| 20-17-330-003-0000 | 6205 S ADA ST | Owned by City - | RT-4 | 16 WEST ENGLEWOOD | Unverified | - |
| 20-17-115-043-0000 | 5648 S RACINE AVE | Owned by City - | B1-1 | 16 WEST ENGLEWOOD | Unverified | |
| 20-17-401-010-0000 | 1105 W 59TH ST | Owned by City - | B3-1 | 16 ENGLEWOOD | Unverified | |
| 20-07-418-005-0000 | 5313 S WOLCOTT AVE | Owned by City - | RS-3 | 16 NEW CITY | Unverified | |
| 20-07-410-033-0000 | 5228 S HONORE ST | Owned by City - | RS-3 | 16 NEW CITY | Unverified | - |
| 20-17-212-007-0000 | 5619 S MORGAN ST | Owned by City - | RS-3 | 16 ENGLEWOOD | Unverified | _ |
| 20-20-102-039-0000 | 6344 S BISHOP ST | Owned by City - | RS-3 | 16 WEST ENGLEWOOD | Unverified | _ |
| | 1319 W 63RD ST | | | 16 WEST ENGLEWOOD | | - |
| 20-20-105-003-0000 | | Owned by City - | C1-2 | | Unverified | - |
| 20-20-210-018-0000 | 6453 S ABERDEEN ST | Owned by City - | RS-3 | 16 ENGLEWOOD | Unverified | - |
| 20-20-211-024-0000 | 6400 S MORGAN ST | Owned by City - | RS-3 | 16 ENGLEWOOD | Unverified | - |
| 20-20-107-003-0000 | 1221 W 63RD ST | Owned by City - | C1-2 | 16 WEST ENGLEWOOD | Unverified | - |
| 20-20-114-028-0000 | 6510 S BISHOP ST | Owned by City - | RS-3 | 16 WEST ENGLEWOOD | Unverified | |
| 20-20-116-002-0000 | 6609 S ASHLAND AVE | Owned by City - | B3-2 | 16 WEST ENGLEWOOD | Unverified | _ |
| 20-19-106-023-0000 | 6345 S HOYNE AVE | Owned by City - | RS-3 | 16 WEST ENGLEWOOD | Unverified | |
| 20-20-301-024-0000 | 6747 S JUSTINE ST | Owned by City - | RS-3 | 16 WEST ENGLEWOOD | Unverified | |
| 20-20-302-015-0000 | | | RS-3 | 16 WEST ENGLEWOOD | Unverified | |
| | 6725 S LAFLIN ST | Owned by City - | | | | |
| 20-20-101-031-0000 | 6324 S LAFLIN ST | Owned by City - | RS-3 | 16 WEST ENGLEWOOD | Unverified | - |
| 20-07-402-007-0000 | 1841 W 51ST ST | Owned by City - | B3-1 | 16 NEW CITY | Unverified | - |
| 20-07-415-024-0000 | 5200 S ASHLAND AVE | Owned by City - | C1-2 | 16 NEW CITY | Unverified | - |
| 20-07-405-008-0000 | 5125 S HERMITAGE AVE | Owned by City - | RS-3 | 16 NEW CITY | Unverified | - |
| 20-17-423-064-0000 | 807 W 61ST ST | Owned by City - | B2-2 | 16 ENGLEWOOD | Unverified | |
| 20-17-431-005-0000 | 6223 S GREEN ST | Owned by City - | C1-3 | 16 ENGLEWOOD | Unverified | |
| 20-17-431-003-0000 | 6219 S GREEN ST | Owned by City - | C1-3 | 16 ENGLEWOOD | Unverified | _ |
| 20-17-406-051-0000 | 853 W 59TH ST | Owned by City - | C1-1 | 16 ENGLEWOOD | Verified | 1/27/2000 - |
| 20-16-300-003-0000 | 5905 S HALSTED ST | Owned by City - | B2-2 | 16 ENGLEWOOD | Unverified | -,, |
| 20-16-307-003-0000 | 6015 S HALSTED ST | Owned by City - | B2-2 | 16 ENGLEWOOD | Unverified | |
| | | | | | | |
| 20-17-412-006-0000 | 6013 S MORGAN ST | Owned by city | RS-3 | 16 ENGLEWOOD | Unverified | - |
| 20-17-404-021-0000 | 5947 S MORGAN ST | Owned by City - | RS-3 | 16 ENGLEWOOD | Unverified | |
| 20-16-300-039-0000 | 740 W 60TH ST | Owned by City - | B2-2 | 16 ENGLEWOOD | Verified | 12/11/1986 - |
| 20-16-300-019-0000 | 5951 S HALSTED ST | Owned by City - | B2-2 | 16 ENGLEWOOD | Unverified | - |
| 20-16-300-015-0000 | 5941 S HALSTED ST | Owned by City - | B2-2 | 16 ENGLEWOOD | Unverified | - |
| 20-17-421-043-0000 | 6122 S PEORIA ST | Owned by City - | PD 74 | 16 ENGLEWOOD | Unverified | - |
| 20-16-315-106-0000 | 6125 S HALSTED ST | Owned by City - | B2-2 | 16 ENGLEWOOD | Unverified | - |
| 20-16-315-100-0000 | 751 W 61ST ST | Owned by City - | B2-2 | 16 ENGLEWOOD | Unverified | |
| 20-16-315-088-0000 | 751 W 61ST ST | Owned by City - | B2-2 | 16 ENGLEWOOD | Unverified | - |
| 20-16-315-092-0000 | 751 W 61ST ST | Owned by City - | B2-2 | 16 ENGLEWOOD | Unverified | _ |
| 20-17-423-074-0000 | 807 W 61ST ST | Owned by City - | B2-2 | 16 ENGLEWOOD | Unverified | |
| | | | B2-2 | | | |
| 20-16-315-091-0000 | 751 W 61ST ST | Owned by City - | | 16 ENGLEWOOD | Unverified | |
| 20-17-101-014-0000 | 5531 S JUSTINE ST | Owned by City - | RS-3 | 16 WEST ENGLEWOOD | Verified | 10/3/1995 - |
| 20-17-423-056-0000 | 806 W 63RD ST | Owned by City - | PD 1227 | 16 ENGLEWOOD | Verified | 1/30/2008 - |
| 20-17-423-068-0000 | 807 W 61ST ST | Owned by City - | B2-2 | 16 ENGLEWOOD | Partially Verified | 1/18/2005 - |
| 20-17-401-011-0000 | 1101 W 59TH ST | Owned by City - | B3-1 | 16 ENGLEWOOD | Verified | 2/13/2002 - |
| 20-17-414-011-0000 | 6023 S PEORIA ST | Owned by City - | RS-3 | 16 ENGLEWOOD | Partially Verified | - |
| 20-17-414-004-0000 | 6009 S PEORIA ST | Owned by City - | RS-3 | 16 ENGLEWOOD | Partially Verified | |
| 20-17-405-046-0000 | 5958 S PEORIA ST | Owned by City - | RS-3 | 16 ENGLEWOOD | Partially Verified | |
| 20-17-406-046-0000 | 5950 S GREEN ST | Owned by City - | RS-3 | 16 ENGLEWOOD | Partially Verified | |
| 20-16-300-041-0000 | 736 W 60TH ST | Owned by City - | B2-2 | 16 ENGLEWOOD | Partially Verified | _ |
| 20-17-423-012-0000 | 6135 S GREEN ST | | C1-2 | 16 ENGLEWOOD | Partially Verified | _ |
| | | | | | | - |
| 20-16-318-009-0000 | 725 W 61ST PL | Owned by City - | RS-3 | 16 ENGLEWOOD | Partially Verified | - |
| 20-16-318-014-0000 | 725 W 61ST PL | Owned by City - | RS-3 | 16 ENGLEWOOD | Partially Verified | - |
| 20-16-318-017-0000 | 725 W 61ST PL | Owned by City - | RS-3 | 16 ENGLEWOOD | Partially Verified | - |
| 20-17-423-052-0000 | 806 W 63RD ST | Owned by City - | PD 1227 | 16 ENGLEWOOD | Partially Verified | |
| 20-16-318-018-0000 | 725 W 61ST PL | Owned by City - | RS-3 | 16 ENGLEWOOD | Partially Verified | |
| 20-17-423-047-0000 | 6128 S HALSTED ST | Owned by City - | B2-2 | 16 ENGLEWOOD | Partially Verified | _ |
| 20-16-315-067-0000 | 626 W 61ST PL | Owned by City - | RS-3 | 16 ENGLEWOOD | Partially Verified | _ |
| 20-07-305-011-0000 | 5160 S HOYNE AVE | | RS-3 | 16 NEW CITY | Verified | 7/25/2007 - |
| | | | | | | - //25/2007 - |
| 20-16-309-029-0000 | 640 W 61ST ST | Owned by City - | RS-3 | 16 ENGLEWOOD | Partially Verified | |
| 20-17-101-017-0000 | 5537 S JUSTINE ST | Owned by City - | RS-3 | 16 WEST ENGLEWOOD | Verified | 3/2/2006 - |
| 20-17-417-036-0000 | 6150 S ABERDEEN ST | Owned by City - | RS-3 | 16 ENGLEWOOD | Verified | 7/23/1980 - |
| 20-18-215-029-0000 | 5618 S ASHLAND AVE | Owned by City - | B3-2 | 16 WEST ENGLEWOOD | Unverified | - |
| 20-17-128-009-0000 | 5944 S ADA ST | Owned by City - | RS-3 | 16 WEST ENGLEWOOD | Unverified | |
| 20-17-230-030-0000 | 840 W 59TH ST | Owned by City - | C1-1 | 16 ENGLEWOOD | Unverified | |
| 20-17-417-039-0000 | 6158 S ABERDEEN ST | Owned by City - | RS-3 | 16 ENGLEWOOD | Unverified | |
| 20-17-305-002-0000 | 1321 W 59TH ST | Owned by City - | C1-1 | 16 WEST ENGLEWOOD | Unverified | _ |
| 20-17-100-004-0000 | 5517 S ASHLAND AVE | Owned by City - | B3-2 | 16 WEST ENGLEWOOD | Unverified | = = |
| 20-17-325-022-0000 | 6216 S JUSTINE ST | Owned by City - | RS-3 | 16 WEST ENGLEWOOD | Unverified | _ |
| 20-17-305-004-0000 | 1317 W 59TH ST | Owned by City - | C1-1 | 16 WEST ENGLEWOOD | Unverified | _ |
| | | | RS-3 | | | - |
| 20-17-305-022-0000 | 5941 S ADA ST | Owned by City - | | 16 WEST ENGLEWOOD | Unverified | - |
| 20-17-426-013-0000 | 6235 S ABERDEEN ST | Owned by City - | RS-3 | 16 ENGLEWOOD | Unverified | - |
| 20-17-116-005-0000 | 5717 S ASHLAND AVE | Owned by City - | PD 1142 | 16 WEST ENGLEWOOD | Unverified | - |
| 20-17-116-006-0000 | 5719 S ASHLAND AVE | Owned by City - | PD 1142 | 16 WEST ENGLEWOOD | Unverified | - |
| 20-17-401-002-0000 | 1121 W 59TH ST | Owned by City - | B3-1 | 16 ENGLEWOOD | Unverified | |
| 20-17-403-007-0000 | 1005 W 59TH ST | Owned by City - | B3-1 | 16 ENGLEWOOD | Unverified | |
| | | | | | | |
| 20-07-409-016-0000 | 5239 S WINCHESTER AVE | Owned by City - | RS-3 | 16 NEW CITY | Unverified | |

| 20-07-410-035-0000 | | | | | | |
|--------------------------------------------------------------------------------------------------------------------------------------------------------------------------------------------------------------------------------------------------------------------------------------------------------------------------------------------------------------------------------------------------------------------------------------------------------------------------------------------------------------------------------------------------------------------------------------------------------------------------------------------------------------------------------------------------------------------------------------------------------------------------------------------------------------------------------------------------------------------------------------------------------------------------------------------------------------------------------------------------------------------------------------------------------------------------------------------------------------------------------------------------------------------------------------------------------------------------------------------------------------------------------------------------------------------------------------------------------------------------------------------------------------------------------------------------------------------------------------------------------------------------------------------------------------------------------------------------------------------------------------------------------------------------------------------------------------------------------------------------------------------------------------------------------------------------------------------------------------------------------------------------------------------------------------------------------------------------------------------------------------------------------------------------------------------------------------------------------------------------------|--------------------------------------------------------------------------------------------------------------------------------------------------------------------------------------------------------------------------------------------------------------------------------------------------------------------------------------------------------------------------------------------------------------------------------------------------------------------------------------------------------------------------------------------------------------------------------------------------------------------------------------------------------------------------------------------------------------------------------------------------------------------------------------------------------------------------------------------------------------------------------------------------------------------------------------------------------------------------------------------------------------------------------------------------------------------------------------------------------------------------------------------------------------------------------------------------------------------------------------------------------------------------------------------------------------------------------------------------------------------------------------------------------------------------------------------------------------------------------------------------------------------------------------------------------------------------------------------------------------------------------------------------------------------------------------------------------------------------------------------------------------------------------------------------------------------------------------------------------------------------------------------------------------------------------------------------------------------------------------------------------------------------------------------------------------------------------------------------------------------------------|---------------------------------------------------------------------------------------------------------------------------------------------------------------------------------------------------------------------------------------------------------------------------------------------------------------------------------------------------------------------------------------------------------------------------------------------------------------------------------------------------------------------------------------------------------------------------------------------------------------------------------------------------------------------------------------------------------------------------------------------------------------------------------------------------------------------------------------------------------------------------------------------------------------------------------------------------------------------------------------------------------------------------------------------------------------------------------------------------------------------------------------------------------------------------------------------------------------------------------------------------------------------------------------------------------------------------|--------------------------------------------------------------------------------------------------------------------------------------------------------------------------|--------------------------------------------------------------------------------------------------------------------------------------------------------------------------------------------------------------------------------------------------------------------------------------------------------------------------------------------------------------------------------------------------------------------------------------------------------------------------------------------------------------------------------------------------------------------------------------------------------------------------------------------------------------------------------------------------------------------------------------------------------------------------------------------------------------------------------------------------------------------------------------------------------------------------------------------------------------------------------------------------------------------------------------------------------------------------------------------------------------------------------------------------------------------------------------------------------------------------------------------------------------------------------------------------------------------------------------------------------------------------------------------------------------------------------------------------------------------------------------------------------------------------------------------------------------------------------------------------------------------------------------------------------------------------------------------------------------------------------------------------------------------------------------------------------------------------------------------------------------------------------------------------------------------------------------------------------------------------------------------------------------------------------------------------------------------------------------------------------------------------------|------------------------------------------------------------------------------------------------------------------------------------------------------------------------------------------------------------------------------------------------------------------------------------------------------------------------------------------------------------------------------------------------------------------------------------------------------------------------------------------------------------------------------------------------------------------------------------------------------------------------------------------------------------------------------------------------------------------------------------------------------------------------------------------------------------------------------------------------------------------------------------------------------|-----------------------------------------|
| | 5232 S HONORE ST | Owned by City - | RS-3 | 16 NEW CITY | Unverified | - |
| 20-19-112-040-0000 | 6442 S HOYNE AVE | Owned by City - | RS-3 | 16 WEST ENGLEWOOD | Verified | 8/31/2017 - |
| 20-07-303-036-0000 | 5124 S DAMEN AVE | Owned by City - | B3-1 | 16 NEW CITY | Verified | 6/14/2004 - |
| 20-08-308-005-0000 20-17-226-039-0000 | 5209 S ASHLAND AVE 1038 W 59TH ST | Owned by City - Owned by City - | C1-2 B3-1 | 16 NEW CITY 16 ENGLEWOOD | Unverified Unverified | Ī |
| 19-13-225-035-0000 | 2512 W 59TH ST | Owned by City - | B3-1 | 16 GAGE PARK | Verified | 6/24/2008 - |
| 20-17-212-017-0000 | 5645 S MORGAN ST | Owned by City - | RS-3 | 16 ENGLEWOOD | Unverified | |
| 20-08-301-010-0000 | 1503 W 51ST ST | Owned by City - | B3-2 | 16 NEW CITY | Unverified | |
| 20-19-313-016-0000 | 2216 W 69TH ST | Owned by City - | M1-1 | 16 CHICAGO LAWN | Unverified | |
| 20-19-404-025-0000 | 6740 S HERMITAGE AVE | Owned by City - | RS-3 | 16 WEST ENGLEWOOD | Unverified | |
| 20-20-400-008-0000 | 6717 S RACINE AVE | Owned by City - | RS-3 | 16 ENGLEWOOD | Unverified | |
| 20-20-105-002-0000 | 1321 W 63RD ST | Owned by City - | C1-2 | 16 WEST ENGLEWOOD | Unverified | |
| 20-20-308-034-0000 | 1552 W 69TH ST | Owned by City - | B3-1 | 16 WEST ENGLEWOOD | Unverified | |
| 20-20-309-013-0000 | 6831 S JUSTINE ST | Owned by City - | RS-3 | 16 WEST ENGLEWOOD | Unverified | |
| 20-20-108-013-0000 | 6435 S ASHLAND AVE | Owned by City - Owned by City - | C1-2 RS-3 | 16 WEST ENGLEWOOD | Unverified | - |
| 20-20-409-032-0000 20-20-410-039-0000 | 6826 S ABERDEEN ST 1040 W 69TH ST | Owned by City - Owned by City - | RS-3 | 16 ENGLEWOOD 16 ENGLEWOOD | Unverified Unverified | - |
| 20-20-410-035-0000 | 6502 S LAFLIN ST | Owned by City - | RS-3 | 16 WEST ENGLEWOOD | Unverified | |
| 20-19-112-026-0000 | 6408 S HOYNE AVE | Owned by City - | RS-3 | 16 WEST ENGLEWOOD | Unverified | |
| 20-17-407-020-0000 | 5900 S HALSTED ST | Owned by City - | B2-2 | 16 ENGLEWOOD | Unverified | _ |
| 20-17-407-027-0000 | 5938 S HALSTED ST | Owned by City - | B2-2 | 16 ENGLEWOOD | Verified | 9/27/1990 - |
| 20-17-423-072-0000 | 807 W 61ST ST | Owned by City - | B2-2 | 16 ENGLEWOOD | Unverified | |
| 20-16-300-030-0000 | 5924 S EMERALD AVE | Owned by City - | RS-3 | 16 ENGLEWOOD | Unverified | |
| 20-16-300-002-0000 | 5903 S HALSTED ST | Owned by City - | B2-2 | 16 ENGLEWOOD | Unverified | |
| 20-16-300-001-0000 | 5901 S HALSTED ST | Owned by City - | B2-2 | 16 ENGLEWOOD | Verified | 5/2/2005 - |
| 20-16-300-005-0000 | 5911 S HALSTED ST | Owned by City - | B2-2 | 16 ENGLEWOOD | Unverified | |
| 20-17-404-022-0000 | 5951 S MORGAN ST | Owned by City - | RS-3 | 16 ENGLEWOOD | Unverified | - |
| 20-17-407-030-0000 | 5944 S HALSTED ST | Owned by City - | B2-2 | 16 ENGLEWOOD | Unverified | |
| 20-16-300-010-0000 20-20-214-024-0000 | 5925 S HALSTED ST 6428 S GREEN ST | Owned by City - Owned by City - | B2-2 RT-4 | 16 ENGLEWOOD 16 ENGLEWOOD | Verified Unverified | 6/7/2005 - |
| 20-16-318-085-0000 | 6125 S HALSTED ST | Owned by City - | B2-2 | 16 ENGLEWOOD | Unverified | |
| 20-17-421-044-0000 | 6122 S PEORIA ST | Owned by City - | PD 74 | 16 ENGLEWOOD | Unverified | _ |
| 20-17-423-041-0000 | 6151 S HALSTED ST | Owned by City - | PD 560 | 16 ENGLEWOOD | Unverified | _ |
| 20-16-315-096-0000 | 6113 S HALSTED ST | Owned by City - | B2-2 | 16 ENGLEWOOD | Unverified | _ |
| 20-17-423-070-0000 | 807 W 61ST ST | Owned by City - | B2-2 | 16 ENGLEWOOD | Unverified | - |
| 20-17-423-075-0000 | 807 W 61ST ST | Owned by City - | B2-2 | 16 ENGLEWOOD | Unverified | |
| 20-16-315-034-0000 | 627 W 61ST ST | Owned by City - | RS-3 | 16 ENGLEWOOD | Unverified | |
| 20-16-309-024-0000 | 656 W 61ST ST | Owned by City - | RS-3 | 16 ENGLEWOOD | Unverified | |
| 20-17-415-009-0000 | 6035 S GREEN ST | Owned by City - | RS-3 | 16 ENGLEWOOD | Verified | 7/28/1999 - |
| 20-17-123-044-0000 | 5756 S RACINE AVE | Owned by City - | B1-1 | 16 WEST ENGLEWOOD | Verified | 6/26/2002 - |
| 20-17-226-037-0000 | 1044 W 59TH ST | Owned by City - | B3-1 | 16 ENGLEWOOD | Verified | 12/29/1999 - |
| 20-16-307-035-0000 | 714 W 60TH PL | Owned by City - | RS-3 B3-2 | 16 ENGLEWOOD | Partially Verified | |
| 20-17-208-006-0000 20-17-400-005-0000 | 5613 S RACINE AVE 1147 W 59TH ST | Owned by City - Owned by City - | B3-2 B3-1 | 16 ENGLEWOOD 16 ENGLEWOOD | Verified Verified | 5/13/2002 - 3/26/1991 - |
| 20-16-318-011-0000 | 725 W 61ST PL | Owned by City - | RS-3 | 16 ENGLEWOOD | | |
| 20-17-421-030-0000 | 6128 S PEORIA ST | Owned by City - | C1-2 | 16 ENGLEWOOD | Partially Verified | _ |
| 20-16-309-041-0000 | 612 W 61ST ST | Owned by City - | RS-3 | 16 ENGLEWOOD | Partially Verified | _ |
| 20-19-305-015-0000 | 2110 W 67TH PL | Owned by City - | RS-2 | 16 WEST ENGLEWOOD | Verified | 5/22/1995 - |
| 20-17-308-019-0000 | 6000 S JUSTINE ST | Owned by City - | RS-3 | 16 WEST ENGLEWOOD | Verified | 5/23/2001 - |
| 20-07-406-020-0000 | 5149 S PAULINA ST | Owned by City - | RS-3 | 16 NEW CITY | Verified | 12/6/2000 - |
| 20-17-222-004-0000 | 5715 S PEORIA ST | Owned by City - | RS-3 | 16 ENGLEWOOD | Unverified | |
| 20 10 105 020 0000 | 6344 S HOYNE AVE | | RS-3 | 16 WEST ENGLEWOOD | Verified | 1/1/1985 - |
| 20-19-105-039-0000 | | Owned by City - | | | | |
| 20-17-317-038-0000 | 1516 W 62ND ST | Owned by City - | RS-3 | 16 WEST ENGLEWOOD | Unverified | |
| 20-17-317-038-0000 20-17-320-047-0000 | 1516 W 62ND ST 6156 S ADA ST | Owned by City - Owned by City - | RS-3 RT-4 | 16 WEST ENGLEWOOD 16 WEST ENGLEWOOD | Unverified Unverified | |
| 20-17-317-038-0000 20-17-320-047-0000 20-17-123-045-0000 | 1516 W 62ND ST 6156 S ADA ST 5758 S RACINE AVE | Owned by City - Owned by City - Owned by City - | RS-3 RT-4 B1-1 | 16 WEST ENGLEWOOD 16 WEST ENGLEWOOD 16 WEST ENGLEWOOD | Unverified Unverified Unverified | - · · · · · · · · · · · · · · · · · · · |
| 20-17-317-038-0000 20-17-320-047-0000 20-17-123-045-0000 20-18-215-028-0000 | 1516 W 62ND ST 6156 S ADA ST 5758 S RACINE AVE 5616 S ASHLAND AVE | Owned by City - Owned by City - Owned by City - Owned by City - | RS-3 RT-4 B1-1 B3-2 | 16 WEST ENGLEWOOD 16 WEST ENGLEWOOD 16 WEST ENGLEWOOD 16 WEST ENGLEWOOD | Unverified Unverified Unverified Unverified | |
| 20-17-317-038-0000 20-17-320-047-0000 20-17-123-045-0000 20-18-215-028-0000 20-18-215-040-0000 | 1516 W 62ND ST 6156 S ADA ST 5758 S RACINE AVE 5616 S ASHLAND AVE 5650 S ASHLAND AVE | Owned by City - | RS-3 RT-4 B1-1 B3-2 B3-2 | 16 WEST ENGLEWOOD | Unverified Unverified Unverified Unverified Unverified | |
| 20-17-317-038-0000 20-17-320-047-0000 20-17-123-045-0000 20-18-215-028-0000 20-18-215-040-0000 20-18-215-042-0000 | 1516 W 62ND ST 6156 S ADA ST 5758 S RACINE AVE 5616 S ASHLAND AVE 5650 S ASHLAND AVE 5656 S ASHLAND AVE | Owned by City | RS-3 RT-4 B1-1 B3-2 B3-2 B3-2 | 16 WEST ENGLEWOOD 16 WEST ENGLEWOOD 16 WEST ENGLEWOOD 16 WEST ENGLEWOOD 16 WEST ENGLEWOOD 16 WEST ENGLEWOOD | Unverified Unverified Unverified Unverified Unverified Unverified | |
| 20-17-317-038-0000 20-17-320-047-0000 20-17-123-045-0000 20-18-215-028-0000 20-18-215-040-0000 | 1516 W 62ND ST 6156 S ADA ST 5758 S RACINE AVE 5616 S ASHLAND AVE 5650 S ASHLAND AVE | Owned by City | RS-3 RT-4 B1-1 B3-2 B3-2 | 16 WEST ENGLEWOOD | Unverified Unverified Unverified Unverified Unverified | |
| 20-17-317-038-0000 20-17-320-047-0000 20-17-123-045-0000 20-18-215-028-0000 20-18-215-040-0000 20-18-215-042-0000 20-17-128-005-0000 | 1516 W 62ND ST 6156 S ADA ST 5758 S RACINE AVE 5616 S ASHLAND AVE 5650 S ASHLAND AVE 5656 S ASHLAND AVE 5656 S ASHLAND AVE 5829 S LOOMIS BLVD | Owned by City | RS-3 RT-4 B1-1 B3-2 B3-2 B3-2 M1-1 | 16 WEST ENGLEWOOD | Unverified Unverified Unverified Unverified Unverified Unverified Unverified | |
| 20-17-317-038-0000 20-17-320-047-0000 20-17-123-045-0000 20-18-215-028-0000 20-18-215-040-0000 20-18-215-042-0000 20-17-128-005-0000 20-17-128-015-0000 | 1516 W 62ND ST 6156 S ADA ST 5758 S RACINE AVE 5616 S ASHLAND AVE 5650 S ASHLAND AVE 5656 S ASHLAND AVE 5829 S LOOMIS BLVD 1342 W 59TH ST | Owned by City | RS-3 RT-4 B1-1 B3-2 B3-2 B3-2 M1-1 M1-1 | 16 WEST ENGLEWOOD | Unverified Unverified Unverified Unverified Unverified Unverified Unverified Unverified Unverified | |
| 20-17-317-038-0000 20-17-320-047-0000 20-18-215-045-0000 20-18-215-028-0000 20-18-215-042-0000 20-17-128-005-0000 20-17-128-015-0000 20-17-17-038-0000 | 1516 W 62ND ST 6156 S ADA ST 5758 S RACINE AVE 5616 S ASHLAND AVE 5650 S ASHLAND AVE 5656 S ASHLAND AVE 5829 S LOOMIS BLVD 1342 W 59TH ST 6154 S ABERDEEN ST 5900 S BISHOP ST 1325 W 59TH ST | Owned by City | RS-3 RT-4 B1-1 B3-2 B3-2 B3-2 M1-1 M1-1 RS-3 | 16 WEST ENGLEWOOD 16 ENGLEWOOD 16 ENGLEWOOD 16 ENGLEWOOD 16 WEST ENGLEWOOD 16 WEST ENGLEWOOD | Unverified | |
| 20-17-317-038-0000 20-17-320-047-0000 20-18-215-045-0000 20-18-215-042-0000 20-18-215-042-0000 20-17-128-005-0000 20-17-128-015-0000 20-17-302-003-0000 20-17-302-003-0000 20-17-302-003-0000 20-17-312-012-0000 | 1516 W 62ND ST 6156 S ADA ST 5788 S RACINE AVE 5616 S ASHLAND AVE 5650 S ASHLAND AVE 5656 S ASHLAND AVE 5829 S LOOMIS BLVD 1342 W 59TH ST 5900 S BISHOP ST 1325 W 59TH ST 5841 S ADA ST | Owned by City | RS-3 RT-4 B1-1 B3-2 B3-2 M1-1 M1-1 RS-3 C1-1 C1-1 M1-1 | 16 WEST ENGLEWOOD 16 ENGLEWOOD 16 WEST ENGLEWOOD 16 WEST ENGLEWOOD 16 WEST ENGLEWOOD | Unverified | |
| 20-17-317-038-0000 20-17-320-047-0000 20-17-320-045-0000 20-18-215-028-0000 20-18-215-040-0000 20-18-215-040-0000 20-17-128-005-0000 20-17-128-005-0000 20-17-320-003-0000 20-17-305-001-0000 20-17-305-001-0000 20-17-115-015-0000 | 1516 W 62ND ST 6156 S ADA ST 5788 S RACINE AVE 5616 S ASHLAND AVE 5650 S ASHLAND AVE 5650 S ASHLAND AVE 5650 S ASHLAND AVE 5829 S LOOMIS BLVD 1342 W 59TH ST 6154 S ABRENEEN ST 5900 S BISHOP ST 1325 W 59TH ST 5841 S ADA ST 5635 S ELIZABETH ST | Owned by City | RS-3 RT-4 B1-1 B3-2 B3-2 M1-1 M1-1 RS-3 C1-1 C1-1 M1-1 RS-3 | 16 WEST ENGLEWOOD | Unverified | |
| 20-17-317-038-0000 20-17-320-047-0000 20-17-320-045-0000 20-18-215-028-0000 20-18-215-040-0000 20-18-215-040-0000 20-17-128-005-0000 20-17-128-005-0000 20-17-328-005-0000 20-17-305-001-0000 20-17-305-001-0000 20-17-305-001-0000 20-17-330-0000 20-17-330-0000 | 1516 W 62ND ST 6156 S ADA ST 5788 S RACINE AVE 5616 S ASHLAND AVE 5650 S ASHLAND AVE 5656 S ASHLAND AVE 5829 S LOOMIS BLVD 1342 W 59TH ST 6154 S ABERDEEN ST 5900 S BISHOP ST 1325 W 59TH ST 5841 S ADA ST 635 S ELIZABETH ST 6209 S ADA ST | Owned by City | RS-3 RT-4 B1-1 B3-2 B3-2 M1-1 M1-1 RS-3 C1-1 C1-1 M1-1 RS-3 RT-4 | 16 WEST ENGLEWOOD 16 ENGLEWOOD 16 ENGLEWOOD 16 WEST ENGLEWOOD | Unverified | |
| 20-17-327-038-0000 20-17-320-047-0000 20-18-215-045-0000 20-18-215-042-0000 20-18-215-042-0000 20-17-128-005-0000 20-17-128-015-0000 20-17-302-003-0000 20-17-302-003-0000 20-17-315-015-0000 20-17-315-015-0000 20-17-115-015-0000 20-17-115-015-0000 20-17-115-015-0000 20-17-116-009-0000 | 1516 W 62ND ST 6156 S ADA ST 5788 S RACINE AVE 5616 S ASHLAND AVE 5650 S ASHLAND AVE 5650 S ASHLAND AVE 5829 S LOOMIS BLVD 1342 W 59TH ST 5900 S BISHOP ST 1325 W 59TH ST 5841 S ADA ST 5633 S ELIZABETH ST 6209 S ADA ST 5727 S ASHLAND AVE | Owned by City | RS-3 RT-4 B1-1 B3-2 B3-2 B3-2 M1-1 M1-1 RS-3 C1-1 C1-1 M1-1 RS-3 RT-4 PD 1142 | 16 WEST ENGLEWOOD | Unverified | |
| 20-17-317-038-0000 20-17-320-047-0000 20-17-320-045-0000 20-18-215-028-0000 20-18-215-040-0000 20-18-215-040-0000 20-17-128-005-0000 20-17-128-005-0000 20-17-320-0000 20-17-305-001-0000 20-17-305-001-0000 20-17-305-001-0000 20-17-310-0000 20-17-310-0000 20-17-116-015-0000 20-17-116-015-0000 20-17-116-015-0000 | 1516 W 62ND ST 6156 S ADA ST 5788 S RACINE AVE 5616 S ASHLAND AVE 5650 S ASHLAND AVE 5650 S ASHLAND AVE 5650 S ASHLAND AVE 5829 S LOOMIS BLVD 1342 W 59TH ST 5145 A SABERDEEN ST 5900 S BISHOP ST 1325 W 59TH ST 5841 S ADA ST 5635 S ELIZABETH ST 6209 S ADA ST 5727 S ASHLAND AVE | Owned by City | RS-3 RT-4 B1-1 B3-2 B3-2 M1-1 M1-1 RS-3 C1-1 C1-1 M1-1 RS-3 RT-4 PD 1142 | 16 WEST ENGLEWOOD | Unverified | |
| 20-17-327-038-0000 20-17-320-047-0000 20-18-215-045-0000 20-18-215-042-0000 20-18-215-042-0000 20-17-128-005-0000 20-17-128-015-0000 20-17-302-003-0000 20-17-302-003-0000 20-17-315-015-0000 20-17-315-015-0000 20-17-115-015-0000 20-17-115-015-0000 20-17-115-015-0000 20-17-116-009-0000 | 1516 W 62ND ST 6156 S ADA ST 5788 S RACINE AVE 5616 S ASHLAND AVE 5650 S ASHLAND AVE 5650 S ASHLAND AVE 5829 S LOOMIS BLVD 1342 W 59TH ST 5900 S BISHOP ST 1325 W 59TH ST 5841 S ADA ST 5633 S ELIZABETH ST 6209 S ADA ST 5727 S ASHLAND AVE | Owned by City | RS-3 RT-4 B1-1 B3-2 B3-2 B3-2 M1-1 M1-1 RS-3 C1-1 C1-1 M1-1 RS-3 RT-4 PD 1142 | 16 WEST ENGLEWOOD | Unverified | |
| 20-17-317-038-0000 20-17-320-047-0000 20-17-320-045-0000 20-18-215-045-0000 20-18-215-040-0000 20-18-215-040-0000 20-17-128-005-0000 20-17-128-005-0000 20-17-128-015-0000 20-17-305-001-0000 20-17-305-001-0000 20-17-305-001-0000 20-17-315-015-0000 20-17-316-009-0000 20-17-116-013-0000 20-17-116-009-0000 20-17-116-009-0000 20-17-116-009-0000 20-17-116-0000 | 1516 W 62ND ST 6156 S ADA ST 5788 S RACINE AVE 5616 S ASHLAND AVE 5650 S ASHLAND AVE 5656 S ASHLAND AVE 5829 S LOOMIS BLVD 1342 W 59TH ST 6154 S ABERDEEN ST 5900 S BISHOP ST 1325 W 59TH ST 5841 S ADA ST 5633 S ELIZABETH ST 6209 S ADA ST 5727 S ASHLAND AVE 6731 S ASHLAND AVE 6011 S ABERDEEN ST | Owned by City | RS-3 RT-4 B1-1 B3-2 B3-2 B3-2 M1-1 M1-1 RS-3 C1-1 C1-1 M1-1 RS-3 RT-4 PD 1142 PD 1142 RS-3 | 16 WEST ENGLEWOOD | Unverified | |
| 20-17-317-038-0000 20-17-320-047-0000 20-18-215-045-0000 20-18-215-042-0000 20-18-215-042-0000 20-17-128-005-0000 20-17-128-015-0000 20-17-128-015-0000 20-17-302-003-0000 20-17-302-003-0000 20-17-315-015-0000 20-17-116-015-0000 20-17-116-015-0000 20-17-116-019-0000 20-17-116-019-0000 20-17-116-019-0000 20-17-116-019-0000 20-17-315-001-0000 | 1516 W 62ND ST 6156 S ADA ST 5788 S RACINE AVE 5616 S ASHLAND AVE 5650 S ASHLAND AVE 5650 S ASHLAND AVE 5829 S LOOMIS BLVD 1342 W 59TH ST 5900 S BISHOP ST 1325 W 59TH ST 5841 S ADA ST 5635 S ELIZABETH ST 6209 S ADA ST 5727 S ASHLAND AVE 5731 S ASHLAND AVE | Owned by City | RS-3 RT-4 B1-1 B3-2 B3-2 M1-1 M1-1 RS-3 C1-1 C1-1 M1-1 RS-3 RT-4 PD 1142 PD 1142 RS-3 RS-3 | 16 WEST ENGLEWOOD 16 STENGLEWOOD 16 WEST ENGLEWOOD | Unverified | |
| 20-17-317-038-0000 20-17-320-047-0000 20-18-215-045-0000 20-18-215-042-0000 20-18-215-042-0000 20-17-128-005-0000 20-17-128-005-0000 20-17-138-005-0000 20-17-302-003-0000 20-17-302-003-0000 20-17-305-001-0000 20-17-315-015-0000 20-17-315-015-0000 20-17-315-015-0000 20-17-315-015-0000 20-17-315-015-0000 20-17-315-015-0000 20-17-315-015-0000 20-17-315-015-0000 20-17-315-015-0000 20-17-315-015-0000 20-17-315-015-0000 20-17-315-015-0000 20-17-315-015-0000 20-17-315-015-0000 20-17-315-015-0000 20-17-315-015-0000 20-17-315-015-0000 | 1516 W 62ND ST 6156 S ADA ST 5788 S RACINE AVE 5616 S ASHLAND AVE 5650 S ASHLAND AVE 5650 S ASHLAND AVE 5829 S LOOMIS BLVD 1342 W 59TH ST 6154 S ABERDEEN ST 5900 S BISHOP ST 1325 W 59TH ST 5841 S ADA ST 5635 S ELIZABETH ST 6209 S ADA ST 5727 S ASHLAND AVE 5731 S ASHLAND AVE 5731 S ASHLAND AVE 5731 S ASHLAND AVE 5731 S ASHLAND AVE 5756 S ABERDEEN ST 6201 S MARSHFIELD AVE 5956 S ABERDEEN ST 5753 S ASHLAND AVE | Owned by City | RS-3 RT-4 B1-1 B3-2 B3-2 M1-1 M1-1 RS-3 C1-1 M1-1 RS-3 RT-4 PD 1142 PD 1142 RS-3 RS-3 RS-3 RS-3 RS-3 | 16 WEST ENGLEWOOD 16 ENGLEWOOD 16 ENGLEWOOD | Unverified | |
| 20-17-317-038-0000 20-17-320-047-0000 20-17-320-047-0000 20-18-215-028-0000 20-18-215-040-0000 20-18-215-040-0000 20-17-128-005-0000 20-17-128-005-0000 20-17-305-001-0000 20-17-305-001-0000 20-17-305-001-0000 20-17-305-001-0000 20-17-310-0000 20-17-310-0000 20-17-310-0000 20-17-310-0000 20-17-310-0000 20-17-310-0000 20-17-315-001-0000 20-17-315-001-0000 20-17-315-001-0000 20-17-315-001-0000 20-17-315-001-0000 20-17-316-018-0000 20-17-316-018-0000 20-17-316-018-0000 20-17-316-018-0000 20-17-316-018-0000 | 1516 W 62ND ST 6156 S ADA ST 5758 S RACINE AVE 5616 S ASHLAND AVE 5650 S ASHLAND AVE 5650 S ASHLAND AVE 5650 S ASHLAND AVE 5629 S LOOMIS BLVD 1342 W 59TH ST 6145 A BRENDEEN ST 5900 S BISHOP ST 1325 W 59TH ST 5841 S ADA ST 5635 S ELIZABETH ST 6209 S ADA ST 5727 S ASHLAND AVE 5731 S ASHLAND AVE 6011 S ABERDEEN ST 6011 S ELIZABETH ST 6012 S MELIZABETH ST 6013 S ELIZABETH ST 6015 S ELIZABETH ST 6015 S ELIZABETH ST 5015 S ASHLAND AVE 5731 S ASHLAND AVE 5735 S ASHLAND AVE 5753 S ASHLAND AVE 5956 S ABERDEEN ST 5753 S ASHLAND AVE 5401 S WOLCOTT AVE | Owned by City | RS-3 RT-4 B1-1 B3-2 B3-2 B3-2 M1-1 M1-1 RS-3 C1-1 C1-1 M1-1 RS-3 RT-4 PD 1142 RS-3 RS-3 RS-3 RS-3 RS-3 RS-3 RS-3 RS-3 | 16 WEST ENGLEWOOD 16 ENGLEWOOD 16 WEST ENGLEWOOD | Unverified | |
| 20-17-317-038-0000 20-17-320-047-0000 20-18-215-045-0000 20-18-215-042-0000 20-18-215-042-0000 20-18-215-042-0000 20-17-128-015-0000 20-17-128-015-0000 20-17-302-003-0000 20-17-302-003-0000 20-17-302-003-0000 20-17-302-003-0000 20-17-115-015-0000 20-17-116-013-0000 20-17-116-013-0000 20-17-315-001-0000 20-17-315-001-0000 20-17-315-001-0000 20-17-315-001-0000 20-17-315-001-0000 20-17-315-001-0000 20-17-315-001-0000 20-17-315-001-0000 20-17-315-001-0000 20-17-315-001-0000 20-17-315-001-0000 20-17-315-001-0000 20-17-315-001-0000 20-17-315-001-0000 20-17-315-001-0000 20-17-315-001-0000 20-17-315-001-0000 20-17-315-001-0000 20-17-315-001-0000 20-17-315-001-0000 20-17-315-001-0000 | 1516 W 62ND ST 6156 S ADA ST 5758 S RACINE AVE 5616 S ASHLAND AVE 5650 S ASHLAND AVE 5650 S ASHLAND AVE 5829 S LOOMIS BLVD 1342 W 59TH ST 6154 S ABENDEEN ST 5900 S BISHOP ST 1325 W 59TH ST 5841 S ADA ST 5635 S ELIZABETH ST 6209 S ADA ST 5727 S ASHLAND AVE 5731 S ASHLAND AVE 5733 S ASHLAND AVE 5753 S ASHLAND AVE 5753 S ASHLAND AVE 5753 S ASHLAND AVE 5751 S W 63RD ST | Owned by City | RS-3 RT-4 B1-1 B3-2 B3-2 M1-1 M1-1 RS-3 C1-1 C1-1 M1-1 RS-3 RT-4 PD 1142 PD 1142 RS-3 RS-3 RS-3 RS-3 RS-3 RS-3 RS-3 RS-3 | 16 WEST ENGLEWOOD 16 NEW CITY 16 CHICAGO LAWN | Unverified | 11/10/1999 |
| 20-17-317-038-0000 20-17-320-047-0000 20-18-215-045-0000 20-18-215-042-0000 20-18-215-042-0000 20-18-215-042-0000 20-17-128-005-0000 20-17-128-005-0000 20-17-302-003-0000 20-17-302-003-0000 20-17-302-003-0000 20-17-315-015-0000 20-17-315-015-0000 20-17-315-015-0000 20-17-315-015-0000 20-17-315-010-0000 20-17-315-001-0000 20-17-315-001-0000 20-17-316-009-0000 20-17-316-009-0000 20-17-316-009-0000 20-17-316-009-0000 20-17-316-009-0000 20-17-316-009-0000 20-17-316-009-0000 20-17-316-009-0000 20-17-316-009-0000 20-17-316-009-0000 20-17-316-0000 20-17-316-0000 20-17-316-0000 20-17-316-0000 20-17-316-0000 20-17-316-0000 20-17-316-0000 20-17-316-0000 20-17-316-0000 20-17-316-00000 20-17-316-00000 20-17-316-00000 20-17-316-00000000000000000000000000000000000 | 1516 W 62ND ST 6156 S ADA ST 5788 S RACINE AVE 5616 S ASHLAND AVE 5650 S ASHLAND AVE 5650 S ASHLAND AVE 5829 S LOOMIS BLVD 1342 W 59TH ST 6154 S ABERDEEN ST 5900 S BISHOP ST 1325 W 59TH ST 5841 S ADA ST 5635 S ELIZABETH ST 6209 S ADA ST 5727 S ASHLAND AVE 5731 S ASHLAND AVE 5736 S ABERDEEN ST 6201 S MARSHFIELD AVE 5956 S ABERDEEN ST 5753 S ASHLAND AVE 5401 S WOLCOTT AVE 5401 S WOLCOTT AVE | Owned by City | RS-3 RT-4 B1-1 B3-2 B3-2 M1-1 M1-1 RS-3 C1-1 M1-1 RS-3 RT-4 PD 1142 PD 1142 RS-3 RS-3 RS-3 RS-3 RS-3 RS-3 RS-3 RS-3 | 16 WEST ENGLEWOOD | Unverified | |
| 20-17-317-038-0000 20-17-320-047-0000 20-18-215-028-0000 20-18-215-040-0000 20-18-215-040-0000 20-18-215-040-0000 20-17-128-005-0000 20-17-128-005-0000 20-17-128-005-0000 20-17-305-001-0000 20-17-305-001-0000 20-17-305-001-0000 20-17-305-001-0000 20-17-310-0000 20-17-310-0000 20-17-310-0000 20-17-310-0000 20-17-410-002-0000 20-17-410-002-0000 20-17-401-0046-0000 20-17-401-006-0000 20-17-401-001-0000 20-17-401-001-0000 20-17-401-001-0000 20-17-401-001-0000 20-17-401-001-0000 20-17-401-001-0000 20-17-401-001-0000 20-17-401-001-0000 20-17-401-001-0000 20-17-401-001-0000 | 1516 W 62ND ST 6156 S ADA ST 5758 S RACINE AVE 5616 S ASHLAND AVE 5650 S ASHLAND AVE 5650 S ASHLAND AVE 5650 S ASHLAND AVE 5629 S LOOMIS BLVD 1342 W 59TH ST 6145 A BRENDEEN ST 5900 S BISHOP ST 1325 W 59TH ST 5841 S ADA ST 5635 S ELIZABETH ST 6209 S ADA ST 5727 S ASHLAND AVE 5731 S ASHLAND AVE 6011 S ABERDEEN ST 6011 S ELIZABETH ST 6012 S MARSHFIELD AVE 5956 S ABERDEEN ST 5735 A SASHLAND AVE 5753 S ASHLAND AVE 5956 S ABERDEEN ST 5753 S ASHLAND AVE 5951 S W 63RD ST 1201 W 63RD ST | Owned by City | RS-3 RT-4 B1-1 B3-2 B3-2 B3-2 M1-1 M1-1 RS-3 C1-1 C1-1 M1-1 RS-3 RT-4 PD 1142 RS-3 RS-3 RS-3 RS-3 RS-3 RS-3 RS-3 RS-3 | 16 WEST ENGLEWOOD | Unverified | 11/10/1999 |
| 20-17-317-038-0000 20-17-320-047-0000 20-18-215-042-0000 20-18-215-042-0000 20-18-215-042-0000 20-18-215-042-0000 20-17-128-015-0000 20-17-128-015-0000 20-17-302-003-0000 20-17-302-003-0000 20-17-302-003-0000 20-17-302-003-0000 20-17-115-015-0000 20-17-116-013-0000 20-17-116-013-0000 20-17-315-001-0000 20-17-315-001-0000 20-17-315-001-0000 20-17-315-001-0000 20-17-315-001-0000 20-17-315-001-0000 20-17-315-001-0000 20-17-315-001-0000 20-17-315-001-0000 20-17-315-001-0000 20-17-315-001-0000 20-17-315-001-0000 20-17-315-001-0000 20-17-315-001-0000 20-17-315-001-0000 20-17-315-001-0000 20-17-315-0000 20-17-315-0000 20-17-315-0000 20-17-315-0000 | 1516 W 62ND ST 6156 S ADA ST 5758 S RACINE AVE 5616 S ASHLAND AVE 5650 S ASHLAND AVE 5650 S ASHLAND AVE 5829 S LOOMIS BLVD 1342 W 59TH ST 6154 S ABENDEEN ST 5900 S BISHOP ST 1325 W 59TH ST 5841 S ADA ST 5635 S ELIZABETH ST 6209 S ADA ST 5727 S ASHLAND AVE 5731 S ASHLAND AVE 5750 S SHERDEEN ST 5753 S ASHLAND AVE 5401 S WOLCOTT AVE 551 W 63RD ST 1201 W 63RD ST 1201 W 63RD ST 5750 S GREEN ST | Owned by City | RS-3 RT-4 B1-1 B3-2 B3-2 M1-1 M1-1 RS-3 C1-1 C1-1 M1-1 RS-3 RT-4 PD 1142 PD 1142 RS-3 RS-3 RS-3 RS-3 RS-3 RS-3 RS-3 RS-3 | 16 WEST ENGLEWOOD 16 NEW CITY 16 CHICAGO LAWN 16 WEST ENGLEWOOD 16 ENGLEWOOD 16 ENGLEWOOD 16 ENGLEWOOD 16 ENGLEWOOD 16 ENGLEWOOD | Unverified | 11/10/1999 - 7/9/1999 - |
| 20-17-317-038-0000 20-17-320-047-0000 20-18-215-042-0000 20-18-215-042-0000 20-18-215-042-0000 20-18-215-042-0000 20-17-128-015-0000 20-17-128-015-0000 20-17-1305-001-0000 20-17-302-003-0000 20-17-305-001-0000 20-17-315-011-0000 20-17-315-001-0000 20-17-315-001-0000 20-17-315-001-0000 20-17-315-001-0000 20-17-316-009-0000 20-17-316-009-0000 20-17-316-009-0000 20-17-316-009-0000 20-17-316-009-0000 20-17-316-009-0000 20-17-316-009-0000 20-17-316-009-0000 20-17-316-009-0000 20-17-316-009-0000 20-17-316-009-0000 20-17-316-009-0000 20-17-316-009-0000 20-17-316-018-0000 20-17-316-018-0000 20-17-316-018-0000 20-17-316-018-0000 20-17-316-018-0000 20-17-316-018-0000 20-17-316-018-0000 20-17-316-018-0000 20-17-316-018-0000 20-17-316-018-0000 20-17-316-018-0000 | 1516 W 62ND ST 6156 S ADA ST 5788 S RACINE AVE 5616 S ASHLAND AVE 5650 S ASHLAND AVE 5650 S ASHLAND AVE 5829 S LOOMIS BLVD 1342 W 59TH 5T 6154 S ABERDEEN ST 5900 S BISHOP ST 1325 W 59TH ST 5841 S ADA ST 5635 S ELIZABETH ST 6209 S ADA ST 5727 S ASHLAND AVE 5731 S W 59TH ST 6201 S MARSHFIELD AVE 5756 S ABERDEEN ST 5750 S GREEN ST | Owned by City | RS-3 RT-4 B1-1 B3-2 B3-2 M1-1 M1-1 RS-3 C1-1 M1-1 RS-3 RT-4 PD 1142 PD 1142 RS-3 RS-3 RS-3 RS-3 RS-3 RS-3 RS-3 RS-3 | 16 WEST ENGLEWOOD 16 ENGLEWOOD 16 ENGLEWOOD 16 WEST ENGLEWOOD 16 WEST ENGLEWOOD 16 WEST ENGLEWOOD 16 ENGLEWOOD | Unverified | 11/10/1999 |
| 20-17-317-038-0000 20-17-320-047-0000 20-18-215-042-0000 20-18-215-042-0000 20-18-215-042-0000 20-18-215-042-0000 20-17-128-015-0000 20-17-128-015-0000 20-17-302-003-0000 20-17-302-003-0000 20-17-302-003-0000 20-17-302-003-0000 20-17-115-015-0000 20-17-116-013-0000 20-17-116-013-0000 20-17-315-001-0000 20-17-315-001-0000 20-17-315-001-0000 20-17-315-001-0000 20-17-315-001-0000 20-17-315-001-0000 20-17-315-001-0000 20-17-315-001-0000 20-17-315-001-0000 20-17-315-001-0000 20-17-315-001-0000 20-17-315-001-0000 20-17-315-001-0000 20-17-315-001-0000 20-17-315-001-0000 20-17-315-001-0000 20-17-315-0000 20-17-315-0000 20-17-315-0000 20-17-315-0000 | 1516 W 62ND ST 6156 S ADA ST 5758 S RACINE AVE 5616 S ASHLAND AVE 5650 S ASHLAND AVE 5650 S ASHLAND AVE 5829 S LOOMIS BLVD 1342 W 59TH ST 6154 S ABENDEEN ST 5900 S BISHOP ST 1325 W 59TH ST 5841 S ADA ST 5635 S ELIZABETH ST 6209 S ADA ST 5727 S ASHLAND AVE 5731 S ASHLAND AVE 5750 S SHERDEEN ST 5753 S ASHLAND AVE 5401 S WOLCOTT AVE 551 W 63RD ST 1201 W 63RD ST 1201 W 63RD ST 5750 S GREEN ST | Owned by City | RS-3 RT-4 B1-1 B3-2 B3-2 M1-1 M1-1 RS-3 C1-1 C1-1 M1-1 RS-3 RT-4 PD 1142 PD 1142 RS-3 RS-3 RS-3 RS-3 RS-3 RS-3 RS-3 RS-3 | 16 WEST ENGLEWOOD 16 NEW CITY 16 CHICAGO LAWN 16 WEST ENGLEWOOD 16 ENGLEWOOD 16 ENGLEWOOD 16 ENGLEWOOD 16 ENGLEWOOD 16 ENGLEWOOD | Unverified | 11/10/1999 - 7/9/1999 - |
| 20-17-317-038-0000 20-17-320-047-0000 20-18-215-028-0000 20-18-215-040-0000 20-18-215-040-0000 20-18-215-040-0000 20-17-128-005-0000 20-17-128-005-0000 20-17-128-005-0000 20-17-305-001-0000 20-17-305-001-0000 20-17-305-001-0000 20-17-305-001-0000 20-17-310-0000 20-17-310-0000 20-17-310-0000 20-17-410-0000 20-17-410-0000 20-17-410-0000 20-17-410-0000 20-17-401-001-0000 20-17-401-001-0000 20-17-401-007-0000 20-17-201-0000 20-17-201-0000 20-17-201-0000 20-17-21-0000 20-17-21-0000 20-17-21-0000 20-17-21-00000 20-17-21-00000 20-17-21-00000 20-17-21-00000 20-17-21-00000 20-17-21-024-0000 20-19-316-026-0000 20-19-316-026-0000 20-19-316-026-0000 | 1516 W 62ND ST 6156 S ADA ST 6156 S ADA ST 5788 S RACINE AVE 5616 S ASHLAND AVE 5650 S ASHLAND AVE 5650 S ASHLAND AVE 5650 S ASHLAND AVE 5829 S LOOMIS BLVD 1342 W 59TH ST 6154 S ABRENEEN ST 5900 S BISHOP ST 1325 W 59TH ST 5841 S ADA ST 5635 S ELIZABETH ST 6209 S ADA ST 5727 S ASHLAND AVE 6011 S ABERDEEN ST 6011 S ELIZABETH ST 6011 S ELIZABETH ST 6011 S ELIZABETH ST 6011 S ELIZABETH ST 6011 S ABRIAND AVE 5731 S ASHLAND AVE 5731 S ASHLAND AVE 5731 S ASHLAND AVE 5956 S ABERDEEN ST 6201 S MARSHFIELD AVE 5956 S ABERDEEN ST 5753 S ASHLAND AVE 5401 S WOLCOTT AVE 2551 W 63RD ST 1201 W 63RD ST 1201 W 63RD ST 5750 S GREEN ST 5600 S MORGAN ST 2048 W 68TH PL 6723 S WINCHESTER AVE | Owned by City | RS-3 RT-4 B1-1 B3-2 B3-2 B3-2 M1-1 M1-1 RS-3 C1-1 C1-1 M1-1 RS-3 RT-4 PD 1142 RS-3 RS-3 RS-3 RS-3 RS-3 RS-3 RS-3 RS-3 | 16 WEST ENGLEWOOD 16 ENGLEWOOD 16 WEST ENGLEWOOD 16 ENGLEWOOD 16 WEST ENGLEWOOD 16 WEST ENGLEWOOD 16 ENGLEWOOD 16 WEST ENGLEWOOD 16 ENGLEWOOD | Unverified | 11/10/1999 - 7/9/1999 - |
| 20-17-317-038-0000 20-17-320-047-0000 20-18-215-045-0000 20-18-215-042-0000 20-18-215-042-0000 20-18-215-042-0000 20-17-128-015-0000 20-17-128-015-0000 20-17-128-015-0000 20-17-302-003-0000 20-17-302-003-0000 20-17-302-003-0000 20-17-315-015-0000 20-17-315-001-0000 20-17-316-013-0000 20-17-316-013-0000 20-17-316-013-0000 20-17-316-013-0000 20-17-315-001-0000 20-17-315-001-0000 20-17-315-001-0000 20-17-315-001-0000 20-17-315-001-0000 20-17-315-001-0000 20-17-315-001-0000 20-17-315-001-0000 20-17-315-001-0000 20-17-315-001-0000 20-17-315-001-0000 20-17-315-001-0000 20-17-315-001-0000 20-17-315-001-0000 20-17-315-001-0000 20-17-315-001-0000 20-17-315-001-0000 20-17-315-001-0000 20-17-315-001-0000 | 1516 W 62ND ST 6156 S ADA ST 5788 S RACINE AVE 5616 S ASHLAND AVE 5650 S ASHLAND AVE 5650 S ASHLAND AVE 5829 S LOOMIS BLVD 1342 W 59TH ST 6154 S ABENDEEN ST 5900 S BISHOP ST 1325 W 59TH ST 6635 S ELIZABETH ST 6209 S ADA ST 5727 S ASHLAND AVE 5731 S ASHLAND AVE 5730 S SABROBEN ST 5750 S SABROBEN ST 5750 S GREEN ST 5753 S MORGAN ST 2048 W 68TH PL 6723 S WINCHESTER AVE 6716 S CARPENTER ST | Owned by City | RS-3 RT-4 B1-1 B3-2 B3-2 M1-1 M1-1 RS-3 C1-1 C1-1 M1-1 RS-3 RT-4 PD 1142 PD 1142 PD 1142 RS-3 RS-3 RS-3 RS-3 RS-3 RS-3 RS-3 RS-3 | 16 WEST ENGLEWOOD 16 ENGLEWOOD 16 NEW CITY 16 CHICAGO LAWN 16 WEST ENGLEWOOD 16 ENGLEWOOD 16 ENGLEWOOD 16 ENGLEWOOD 16 ENGLEWOOD 16 WEST ENGLEWOOD 16 ENGLEWOOD 16 WEST ENGLEWOOD | Unverified | 11/10/1999 - 7/9/1999 - |
| 20-17-317-038-0000 20-17-320-047-0000 20-18-215-042-0000 20-18-215-042-0000 20-18-215-042-0000 20-18-215-042-0000 20-17-128-015-0000 20-17-128-015-0000 20-17-128-015-0000 20-17-302-003-0000 20-17-302-003-0000 20-17-302-003-0000 20-17-315-015-0000 20-17-315-001-0000 20-17-316-009-0000 20-17-316-009-0000 20-17-316-009-0000 20-17-316-009-0000 20-17-316-009-0000 20-17-316-009-0000 20-17-316-009-0000 20-17-316-009-0000 20-17-316-009-0000 20-17-316-009-0000 20-17-316-009-0000 20-17-316-009-0000 20-17-316-009-0000 20-17-316-009-0000 20-17-316-018-0000 20-17-316-018-0000 20-17-316-018-0000 20-17-316-018-0000 20-17-316-018-0000 20-17-316-018-0000 20-17-316-018-0000 20-17-316-018-0000 20-17-316-018-0000 20-17-316-018-0000 20-17-316-026-0000 20-19-316-026-0000 20-19-316-026-0000 20-20-30-0000 20-20-30-0000 20-20-30-0000 20-20-30-0000 | 1516 W 62ND ST 6156 S ADA ST 5788 S RACINE AVE 5616 S ASHLAND AVE 5650 S ASHLAND AVE 5650 S ASHLAND AVE 5829 S LOOMIS BLVD 1342 W 59TH ST 6154 S ABERDEEN ST 5900 S BISHOP ST 1325 W 59TH ST 5841 S ADB ST 5635 S ELIZABETH ST 6209 S ADA ST 5727 S ASHLAND AVE 5731 S ASHLAND AVE 5730 S ABERDEEN ST 5750 S ABERDEEN ST 5750 S GREEN ST | Owned by City | RS-3 RT-4 B1-1 B3-2 B3-2 M1-1 M1-1 RS-3 C1-1 M1-1 RS-3 RT-4 PD 1142 PD 1142 RS-3 RS-3 RS-3 RS-3 RS-3 RS-3 RS-3 RS-3 | 16 WEST ENGLEWOOD 16 ENGLEWOOD 16 ENGLEWOOD 16 ENGLEWOOD 16 ENGLEWOOD 16 ENGLEWOOD 16 WEST ENGLEWOOD 16 WEST ENGLEWOOD 16 ENGLEWOOD 16 WEST ENGLEWOOD 16 WEST ENGLEWOOD 16 WEST ENGLEWOOD 16 ENGLEWOOD 16 ENGLEWOOD 16 ENGLEWOOD 16 ENGLEWOOD 16 ENGLEWOOD 16 WEST ENGLEWOOD 16 ENGLEWOOD 16 ENGLEWOOD 16 WEST ENGLEWOOD 16 WEST ENGLEWOOD | Unverified | 11/10/1999 - 7/9/1999 - |
| 20-17-317-038-0000 20-17-320-047-0000 20-18-215-042-0000 20-18-215-042-0000 20-18-215-042-0000 20-18-215-042-0000 20-17-128-005-0000 20-17-128-005-0000 20-17-128-005-0000 20-17-302-003-0000 20-17-302-003-0000 20-17-302-003-0000 20-17-315-001-0000 20-17-315-001-0000 20-17-316-009-0000 20-17-316-009-0000 20-17-316-009-0000 20-17-316-009-0000 20-17-316-009-0000 20-17-316-009-0000 20-17-316-009-0000 20-17-316-009-0000 20-17-316-009-0000 20-17-316-009-0000 20-17-316-009-0000 20-17-316-009-0000 20-17-316-009-0000 20-17-316-0000 20-17-316-0000 20-17-316-0000 20-17-316-0000 20-17-316-0000 20-17-316-0000 20-17-316-0000 20-17-316-0000 20-17-316-0000 20-17-316-0000 20-17-316-0000 20-17-316-0000 20-17-316-0000 20-17-316-0000 20-20-30000 20-20-30000 20-20-30000 20-20-30000 20-20-30000 20-20-30000 | 1516 W 62ND ST 6156 S ADA ST 5788 S RACINE AVE 5616 S ASHLAND AVE 5650 S ASHLAND AVE 5650 S ASHLAND AVE 5829 S LOOMIS BLVD 1342 W 59TH 5T 6154 S ABERDEEN ST 5900 S BISHOP ST 1325 W 59TH ST 5841 S ADB ST 5635 S ELIZABETH ST 6209 S ADA ST 5727 S ASHLAND AVE 5731 S ASHLAND AVE 5730 S GREEN ST 5750 S GREEN ST | Owned by City | RS-3 RT-4 B1-1 B3-2 B3-2 M1-1 M1-1 RS-3 C1-1 M1-1 RS-3 RT-4 PD 1142 PD 1142 RS-3 RS-3 RS-3 RS-3 RS-3 RS-3 RS-3 RS-3 | 16 WEST ENGLEWOOD 16 ENGLEWOOD 16 ENGLEWOOD 16 ENGLEWOOD 16 WEST ENGLEWOOD 16 ENGLEWOOD 16 ENGLEWOOD 16 WEST ENGLEWOOD | Unverified | 11/10/1999 - 7/9/1999 - |
| 20-17-317-038-0000 20-17-320-047-0000 20-18-215-045-0000 20-18-215-042-0000 20-18-215-042-0000 20-18-215-042-0000 20-17-128-005-0000 20-17-128-005-0000 20-17-318-005-0000 20-17-318-005-0000 20-17-319-001-0000 20-17-319-001-0000 20-17-315-001-0000 20-17-315-001-0000 20-17-315-001-0000 20-17-315-001-0000 20-17-315-001-0000 20-17-315-001-0000 20-17-315-001-0000 20-17-315-001-0000 20-17-315-001-0000 20-17-315-001-0000 20-17-315-001-0000 20-17-315-001-0000 20-17-315-001-0000 20-17-315-001-0000 20-17-315-001-0000 20-20-315-0000 20-20-315-0000 20-20-315-0000 20-20-315-0000 20-20-310-0000 20-20-310-0000 20-20-310-0000 20-20-310-0000 20-20-310-0000 20-20-310-0000 20-20-310-0000 20-20-310-0000 20-20-310-0000 20-20-310-0000 20-20-310-0000 20-20-310-0000 20-20-310-0000 20-20-310-0000 20-20-310-0000 20-20-310-0000 20-20-310-0000 20-20-310-0000 20-20-310-0000 20-20-310-0000 | 1516 W 62ND ST 6156 S ADA ST 5758 S RACINE AVE 5616 S ASHLAND AVE 5650 S ASHLAND AVE 5650 S ASHLAND AVE 5829 S LOOMIS BLVD 1342 W 59TH ST 6154 S ABERDEEN ST 5900 S BISHOP ST 1325 W 59TH ST 5841 S ADA ST 5737 S ASHLAND AVE 5731 S ASHLAND AVE 6731 S ASHLAND AVE 6731 S ASHLAND AVE 5731 S ASHLAND AVE 5731 S ASHLAND AVE 6011 S LUZABETH ST 6201 S MARSHFIELD AVE 5956 S ABERDEEN ST 5753 S ASHLAND AVE 5751 S ASHLAND AVE 5751 S ASHLAND AVE 5751 S ASHLAND ST 5753 S ASHLAND ST 5753 S ASHLAND ST 5753 S ASHLAND ST 5750 S GREEN ST | Owned by City | RS-3 RT-4 B1-1 B3-2 B3-2 M1-1 M1-1 RS-3 C1-1 C1-1 C1-1 RS-3 RT-4 PD 1142 PD 1142 PD 1142 RS-3 RS-3 RS-3 RS-3 RS-3 RS-3 RS-3 RS-3 | 16 WEST ENGLEWOOD 16 ENGLEWOOD 16 ENGLEWOOD 16 NEW CITY 16 CHICAGO LAWN 16 WEST ENGLEWOOD 16 ENGLEWOOD 16 ENGLEWOOD 16 ENGLEWOOD 16 ENGLEWOOD 16 WEST ENGLEWOOD 16 ENGLEWOOD 16 ENGLEWOOD | Unverified | 11/10/1999 - 7/9/1999 - |
| 20-17-317-038-0000 20-17-320-047-0000 20-18-215-045-0000 20-18-215-042-0000 20-18-215-042-0000 20-18-215-042-0000 20-17-128-005-0000 20-17-128-005-0000 20-17-138-0000 20-17-305-001-0000 20-17-305-001-0000 20-17-115-015-0000 20-17-115-015-0000 20-17-116-013-0000 20-17-116-013-0000 20-17-116-013-0000 20-17-116-013-0000 20-17-116-013-0000 20-17-116-013-0000 20-17-116-013-0000 20-17-116-013-0000 20-17-116-013-0000 20-17-116-013-0000 20-17-116-013-0000 20-17-116-013-0000 20-17-116-013-0000 20-17-116-013-0000 20-17-116-013-0000 20-17-116-013-0000 20-17-116-013-0000 20-20-107-007-0000 20-17-110-024-0000 20-17-110-024-0000 20-17-110-024-0000 20-17-110-024-0000 20-17-110-024-0000 20-17-110-024-0000 20-17-110-010-0000 20-20-107-007-0000 20-20-107-007-0000 20-20-107-007-0000 20-20-107-007-0000 20-20-107-018-0000 20-20-107-018-0000 20-20-107-018-0000 20-20-107-0000 20-20-107-0000 20-20-108-0000 20-20-108-0000 20-20-108-0000 20-20-108-0000 | 1516 W 62ND ST 6156 S ADA ST 5788 S RACINE AVE 5616 S ASHLAND AVE 5650 S ASHLAND AVE 5650 S ASHLAND AVE 5829 S LOOMIS BLVD 1342 W 59TH ST 6154 S ABERDEEN ST 5900 S BISHOP ST 1325 W 59TH ST 5841 S ADA ST 5727 S ASHLAND AVE 5731 S ASHLAND AVE 5750 S GREEN ST | Owned by City | RS-3 RT-4 B1-1 B3-2 B3-2 M1-1 M1-1 RS-3 C1-1 C1-1 RS-3 RT-4 PD 1142 PD 1142 RS-3 RS-3 RS-3 RS-3 RS-3 RS-3 RS-3 RS-3 | 16 WEST ENGLEWOOD 16 ENGLEWOOD 16 ENGLEWOOD 16 WEST ENGLEWOOD 16 ENGLEWOOD | Unverified | 11/10/1999 - 7/9/1999 - |
| 20-17-317-038-0000 20-17-320-047-0000 20-18-215-042-0000 20-18-215-042-0000 20-18-215-042-0000 20-18-215-042-0000 20-17-128-005-0000 20-17-128-005-0000 20-17-138-005-0000 20-17-302-003-0000 20-17-302-003-0000 20-17-302-003-0000 20-17-315-001-0000 20-17-315-001-0000 20-17-316-009-0000 20-17-316-009-0000 20-17-316-009-0000 20-17-316-009-0000 20-17-316-009-0000 20-17-316-009-0000 20-17-316-009-0000 20-17-316-009-0000 20-17-316-009-0000 20-17-316-009-0000 20-17-316-009-0000 20-17-316-009-0000 20-17-316-009-0000 20-17-316-009-0000 20-17-316-0000 20-17-316-0000 20-17-316-0000 20-17-316-0000 20-17-316-0000 20-17-316-0000 20-17-316-0000 20-17-316-0000 20-17-316-0000 20-17-316-0000 20-17-316-0000 20-17-316-0000 20-19-316-026-0000 20-19-316-026-0000 20-20-407-001-0000 20-20-409-010-0000 20-20-409-010-0000 20-20-410-040-0000 20-20-410-040-0000 | 1516 W 62ND ST 6156 S ADA ST 5788 S RACINE AVE 5616 S ASHLAND AVE 5650 S ASHLAND AVE 5650 S ASHLAND AVE 5829 S LOOMIS BLVD 1342 W 59TH ST 6154 S ABREDEEN ST 5900 S BISHOP ST 1325 W 59TH ST 5841 S ADA ST 5635 S ELIZABETH ST 6209 S ADA ST 5727 S ASHLAND AVE 5731 S ASHLAND AVE 5730 S GREEN ST 5750 S GREEN ST | Owned by City | RS-3 RT-4 B1-1 B3-2 B3-2 M1-1 M1-1 RS-3 C1-1 C1-1 C1-1 RS-3 RT-4 PD 1142 PD 1142 RS-3 RS-3 RS-3 RS-3 RS-3 C2-2 RS-3 B1-1 C1-2 RS-3 RS-3 RS-3 RS-3 RS-3 RS-3 RS-3 RS-3 | 16 WEST ENGLEWOOD 16 ENGLEWOOD 16 ENGLEWOOD 16 ENGLEWOOD 16 WEST ENGLEWOOD 16 ENGLEWOOD 16 ENGLEWOOD 16 WEST ENGLEWOOD 16 ENGLEWOOD 16 ENGLEWOOD 16 ENGLEWOOD 16 WEST ENGLEWOOD 16 WEST ENGLEWOOD 16 WEST ENGLEWOOD 16 WEST ENGLEWOOD | Unverified | 11/10/1999 - 7/9/1999 - |
| 20-17-317-038-0000 20-17-320-047-0000 20-18-215-045-0000 20-18-215-042-0000 20-18-215-042-0000 20-18-215-042-0000 20-17-128-005-0000 20-17-128-015-0000 20-17-138-005-0000 20-17-315-0000 20-17-315-0000 20-17-315-0000 20-17-315-0000 20-17-315-0000 20-17-315-0000 20-17-315-0000 20-17-315-0000 20-17-315-0000 20-17-315-0000 20-17-315-0000 20-17-315-0000 20-17-315-0000 20-17-315-0000 20-17-315-0000 20-17-315-0000 20-17-315-0000 20-17-315-0000 20-17-315-0000 20-17-315-0000 20-17-315-0000 20-17-315-0000 20-17-315-0000 20-17-315-0000 20-17-315-0000 20-17-315-0000 20-17-315-0000 20-17-315-0000 20-17-315-0000 20-17-315-0000 20-17-315-0000 20-17-315-0000 20-17-315-0000 20-17-315-0000 20-17-315-0000 20-17-315-0000 20-17-315-0000 20-17-315-0000 20-20-310-0000 20-20-310-0000 20-20-310-0000 20-20-310-0000 20-20-310-0000 20-20-310-0000 20-20-310-0000 20-20-310-0000 20-20-310-0000 20-20-310-0000 20-20-310-0000 20-20-310-0000 20-20-310-0000 20-20-310-0000 20-20-310-0000 20-20-310-0000 20-20-310-0000 20-20-310-0000 20-20-310-0000 20-20-310-0000 20-20-310-0000 20-20-310-0000 20-20-310-0000 20-20-310-0000 20-20-310-0000 20-20-310-0000 20-20-310-0000 20-20-310-0000 20-20-310-0000 20-20-310-0000 20-20-310-0000 20-20-310-0000 20-20-310-0000 20-20-310-0000 20-20-310-0000 20-20-310-0000 20-20-310-0000 20-20-310-0000 20-20-310-0000 20-20-310-0000 20-20-310-0000 20-20-310-0000 20-20-310-0000 20-20-310-0000 20-20-310-0000 20-20-310-0000 20-20-310-0000 20-20-310-0000 20-20-310-0000 20-20-310-0000 | 1516 W 62ND ST 6156 S ADA ST 5758 S RACINE AVE 5616 S ASHLAND AVE 5650 S ASHLAND AVE 5650 S ASHLAND AVE 5829 S LOOMIS BLVD 1342 W 59TH ST 6154 S ABERDEEN ST 5900 S BISHOP ST 1325 W 59TH ST 5841 S ADA ST 5635 S ELIZABETH ST 6209 S ADA ST 5727 S ASHLAND AVE 5731 S ASHLAND AVE 6011 S ABERDEEN ST 6001 S ELIZABETH ST 6201 S ADA ST 5727 S ASHLAND AVE 5731 S ASHLAND AVE 5735 S ASHLAND AVE 5750 S GREEN ST 5753 S ASHLAND AVE 5751 S WORDEN ST 5750 S GREEN ST | Owned by City | RS-3 RT-4 B1-1 B3-2 B3-2 M1-1 M1-1 RS-3 C1-1 C1-1 C1-1 RS-3 RT-4 PD 1142 PD 1142 PD 1142 RS-3 RS-3 RS-3 RS-3 RS-3 RS-3 RS-3 C1-2 RS-3 RS-3 RS-3 RS-3 RS-3 RS-3 RS-3 RS-3 | 16 WEST ENGLEWOOD 16 ENGLEWOOD 16 NEW CITY 16 CHICAGO LAWN 16 WEST ENGLEWOOD 16 ENGLEWOOD 16 ENGLEWOOD 16 ENGLEWOOD 16 WEST ENGLEWOOD 16 ENGLEWOOD 16 WEST ENGLEWOOD | Unverified | 11/10/1999 - 7/9/1999 - |
| 20-17-317-038-0000 20-17-320-047-0000 20-18-215-045-0000 20-18-215-042-0000 20-18-215-042-0000 20-18-215-042-0000 20-17-128-005-0000 20-17-128-005-0000 20-17-138-0000 20-17-305-001-0000 20-17-305-001-0000 20-17-115-015-0000 20-17-115-015-0000 20-17-116-015-0000 20-17-116-015-0000 20-17-116-015-0000 20-17-116-015-0000 20-17-116-015-0000 20-17-116-015-0000 20-17-116-015-0000 20-17-116-015-0000 20-17-116-015-0000 20-17-116-015-0000 20-17-116-015-0000 20-17-116-015-0000 20-17-116-015-0000 20-17-116-015-0000 20-17-116-015-0000 20-17-116-015-0000 20-17-116-015-0000 20-17-116-015-0000 20-17-116-015-0000 20-17-116-015-0000 20-20-107-007-0000 20-20-107-007-0000 20-20-107-007-0000 20-20-107-007-0000 20-20-107-007-0000 20-20-107-007-0000 20-20-107-007-0000 20-20-107-005-0000 20-20-107-005-0000 20-20-107-005-0000 20-20-116-0000 20-20-116-0000 20-20-116-0000 20-20-116-0000 20-20-116-0000 20-20-116-0000 20-20-116-0000 20-20-116-0000 20-20-116-0000 20-20-116-0000 20-20-116-0000 20-20-20-116-0000 | 1516 W 62ND ST 6156 S ADA ST 5788 S RACINE AVE 5616 S ASHLAND AVE 5650 S ASHLAND AVE 5650 S ASHLAND AVE 5829 S LOOMIS BLVD 1342 W 59TH ST 6154 S ABERDEEN ST 5900 S BISHOP ST 1325 W 59TH ST 5635 S ELIZABETH ST 6209 S ADA ST 5727 S ASHLAND AVE 5731 S ASHLAND ST 6001 S MERDEEN ST 5750 S GREEN ST | Owned by City | RS-3 RT-4 B1-1 B3-2 B3-2 M1-1 M1-1 RS-3 C1-1 C1-1 RS-3 RT-4 PD 1142 PD 1142 PD 1142 RS-3 RS-3 RS-3 RS-3 RS-3 RS-3 RS-3 RS-3 | 16 WEST ENGLEWOOD 16 ENGLEWOOD 16 ENGLEWOOD 16 ENGLEWOOD 16 WEST ENGLEWOOD 16 ENGLEWOOD 16 WEST ENGLEWOOD | Unverified | 11/10/1999 - 7/9/1999 - |
| 20-17-317-038-0000 20-17-320-047-0000 20-18-215-042-0000 20-18-215-042-0000 20-18-215-042-0000 20-18-215-042-0000 20-17-128-005-0000 20-17-128-005-0000 20-17-128-005-0000 20-17-302-003-0000 20-17-302-003-0000 20-17-302-003-0000 20-17-315-001-0000 20-17-315-001-0000 20-17-315-001-0000 20-17-316-009-0000 20-17-316-009-0000 20-17-316-009-0000 20-17-316-009-0000 20-17-316-009-0000 20-17-316-009-0000 20-17-316-009-0000 20-17-316-009-0000 20-17-316-009-0000 20-17-316-009-0000 20-17-316-009-0000 20-17-316-009-0000 20-17-316-009-0000 20-17-316-009-0000 20-17-316-009-0000 20-17-316-009-0000 20-17-316-009-0000 20-17-316-009-0000 20-17-316-009-0000 20-20-309-010-0000 20-20-309-010-0000 20-20-410-0000 20-20-20-309-010-0000 20-20-20-309-010-0000 20-20-20-309-0000 20-20-313-016-0000 20-20-20-37-0000 20-20-20-37-0000 20-20-20-37-0000 20-20-213-016-0000 20-20-213-016-0000 20-20-213-016-0000 20-20-216-017-0000 | 1516 W 62ND ST 6156 S ADA ST 5788 S RACINE AVE 5616 S ASHLAND AVE 5650 S ASHLAND AVE 5650 S ASHLAND AVE 5829 S LOOMIS BLVD 1342 W 59TH ST 6154 S ABREDEEN ST 5900 S BISHOP ST 1325 W 59TH ST 5841 S ADA ST 5635 S ELIZABETH ST 6209 S ADA ST 5727 S ASHLAND AVE 5731 S ASHLAND AVE 5730 S GREEN ST 5750 S GREEN ST | Owned by City | RS-3 RT-4 B1-1 B3-2 B3-2 M1-1 M1-1 RS-3 C1-1 C1-1 C1-1 RS-3 RT-4 PD 1142 PD 1142 RS-3 RS-3 RS-3 RS-3 RS-3 C2-2 RS-3 RS-3 RS-3 RS-3 RS-3 RS-3 RS-3 RS-3 | 16 WEST ENGLEWOOD 16 ENGLEWOOD 16 ENGLEWOOD 16 ENGLEWOOD 16 WEST ENGLEWOOD 16 ENGLEWOOD 16 ENGLEWOOD 16 WEST ENGLEWOOD 16 ENGLEWOOD 16 ENGLEWOOD 16 WEST ENGLEWOOD | Unverified | 11/10/1999 - 7/9/1999 - |
| 20-17-317-038-0000 20-17-320-047-0000 20-18-215-042-0000 20-18-215-042-0000 20-18-215-042-0000 20-18-215-042-0000 20-17-128-005-0000 20-17-128-015-0000 20-17-128-015-0000 20-17-302-003-0000 20-17-302-003-0000 20-17-302-003-0000 20-17-315-015-0000 20-17-315-015-0000 20-17-315-015-0000 20-17-315-010-0000 20-17-315-001-0000 20-17-315-001-0000 20-17-315-001-0000 20-17-315-001-0000 20-17-315-001-0000 20-17-315-001-0000 20-17-315-001-0000 20-17-315-001-0000 20-17-315-001-0000 20-17-315-001-0000 20-17-315-001-0000 20-17-315-001-0000 20-17-315-001-0000 20-20-107-007-0000 20-107-007-0000 20-107-007-0000 20-107-007-0000 20-107-007-0000 20-107-007-0000 20-107-007-0000 20-107-007-0000 20-107-007-0000 20-20-107-007-0000 20-20-107-007-0000 20-20-107-008-0000 20-20-107-018-0000 20-20-107-018-0000 20-20-108-008-0000 20-20-118-016-0000 20-20-218-018-0000 20-20-218-018-0000 20-20-218-018-0000 20-20-218-018-0000 20-20-218-018-0000 20-20-218-018-0000 20-20-218-018-0000 20-20-218-018-0000 20-20-218-018-0000 20-20-118-017-0000 20-20-118-017-0000 20-20-118-017-0000 20-20-31-0000 20-20-31-0000 | 1516 W 62ND ST 6156 S ADA ST 5788 S RACINE AVE 5616 S ASHLAND AVE 5650 S ASHLAND AVE 5650 S ASHLAND AVE 5829 S LOOMIS BLVD 1342 W 59TH ST 6154 S ABERDEEN ST 5900 S BISHOP ST 1325 W 59TH ST 5841 S ADA ST 5735 S ELIZABETH ST 6209 S ADA ST 5727 S ASHLAND AVE 5731 S ASHLAND AVE 5736 S ABERDEEN ST 5750 S GREEN ST 5750 S GREEN ST 5760 S MORGAN ST 2048 W 68TH PL 6723 S WINCHESTER AVE 6716 S CARPENTER ST 6833 S JUSTINE ST 1223 W 63RD ST 6338 S RACINE AVE 6559 S MAY ST 6423 S ASHLAND AVE 1038 W 69TH ST 6424 S ASHLAND AVE 1038 W 69TH ST | Owned by City | RS-3 RT-4 B1-1 B3-2 B3-2 M1-1 M1-1 RS-3 C1-1 C1-1 RS-3 RT-4 PD 1142 PD 1142 PD 1142 RS-3 RS-3 RS-3 RS-3 RS-3 RS-3 RS-3 RS-3 | 16 WEST ENGLEWOOD 16 WEST ENGLEWOOD 16 WEST ENGLEWOOD | Unverified | 11/10/1999 - 7/9/1999 - |
| 20-17-317-038-0000 20-17-320-047-0000 20-18-215-042-0000 20-18-215-042-0000 20-18-215-042-0000 20-18-215-042-0000 20-17-128-005-0000 20-17-128-005-0000 20-17-128-005-0000 20-17-302-003-0000 20-17-302-003-0000 20-17-302-003-0000 20-17-315-001-0000 20-17-315-001-0000 20-17-315-001-0000 20-17-316-009-0000 20-17-316-009-0000 20-17-316-009-0000 20-17-316-009-0000 20-17-316-009-0000 20-17-316-009-0000 20-17-316-009-0000 20-17-316-009-0000 20-17-316-009-0000 20-17-316-009-0000 20-17-316-009-0000 20-17-316-009-0000 20-17-316-009-0000 20-17-316-009-0000 20-17-316-009-0000 20-17-316-009-0000 20-17-316-009-0000 20-17-316-009-0000 20-17-316-009-0000 20-20-309-010-0000 20-20-309-010-0000 20-20-410-0000 20-20-20-309-010-0000 20-20-20-309-010-0000 20-20-20-309-0000 20-20-313-016-0000 20-20-20-37-0000 20-20-20-37-0000 20-20-20-37-0000 20-20-213-016-0000 20-20-213-016-0000 20-20-213-016-0000 20-20-216-017-0000 | 1516 W 62ND ST 6156 S ADA ST 5788 S RACINE AVE 5616 S ASHLAND AVE 5650 S ASHLAND AVE 5650 S ASHLAND AVE 5829 S LOOMIS BLVD 1342 W 59TH ST 6154 S ABREDEEN ST 5900 S BISHOP ST 1325 W 59TH ST 5841 S ADA ST 5635 S ELIZABETH ST 6209 S ADA ST 5727 S ASHLAND AVE 5731 S ASHLAND AVE 5730 S GREEN ST 5750 S GREEN ST | Owned by City | RS-3 RT-4 B1-1 B3-2 B3-2 M1-1 M1-1 RS-3 C1-1 C1-1 C1-1 RS-3 RT-4 PD 1142 PD 1142 PD 1142 RS-3 RS-3 RS-3 RS-3 RS-3 RS-3 RS-3 RS-3 | 16 WEST ENGLEWOOD 16 ENGLEWOOD 16 ENGLEWOOD 16 ENGLEWOOD 16 WEST ENGLEWOOD 16 ENGLEWOOD 16 ENGLEWOOD 16 WEST ENGLEWOOD 16 ENGLEWOOD 16 ENGLEWOOD 16 WEST ENGLEWOOD | Unverified | 11/10/1999 - 7/9/1999 - |
| 20-17-317-038-0000 20-17-320-047-0000 20-18-215-045-0000 20-18-215-042-0000 20-18-215-042-0000 20-18-215-042-0000 20-17-128-005-0000 20-17-128-005-0000 20-17-138-005-0000 20-17-303-0000 20-17-303-0000 20-17-303-0000 20-17-303-0000 20-17-315-001 20-17-315-001 20-17-315-001 20-17-315-001 20-17-315-001 20-17-315-001 20-17-315-001 20-17-315-001 20-17-315-001 20-17-315-001 20-17-315-001 20-17-315-001 20-17-315-001 20-17-315-001 20-17-315-001 20-17-315-001 20-17-315-001 20-17-315-001 20-17-315-001 20-17-315-001 20-17-315-001 20-17-315-001 20-17-315-001 20-17-315-001 20-17-315-001 20-17-315-001 20-17-315-001 20-17-315-001 20-17-315-001 20-17-315-001 20-17-315-001 20-17-315-001 20-17-315-001 20-17-315-001 20-17-315-001 20-17-315-001 20-17-315-001 20-17-315-001 20-17-315-001 20-20-309-0114-0000 20-20-309-0114-0000 20-20-309-0114-0000 20-20-319-0000 20-20-310-0000 20-20-310-0000 20-20-310-0000 20-20-310-0000 20-20-310-0000 20-20-310-0000 20-20-310-0000 20-20-310-0000 20-20-310-0000 20-20-310-0000 20-20-310-0000 20-20-310-0000 20-20-310-0000 20-20-310-0000 20-20-310-0000 20-20-310-0000 20-20-310-0000 20-20-310-0000 20-20-310-0000 20-20-310-0000 20-20-310-0000 20-20-310-0000 20-20-310-0000 20-20-310-0000 20-20-310-0000 20-20-310-0000 20-20-310-0000 20-20-310-0000 20-20-310-0000 20-20-310-0000 20-20-310-0000 20-20-310-0000 20-20-310-0000 20-20-310-0000 20-20-310-0000 20-20-310-0000 20-20-310-0000 20-20-310-0000 20-20-310-0000 20-20-310-0000 20-20-310-0000 20-20-310-0000 20-20-310-0000 20-20-310-0000 20-20-310-0000 20-20-310-0000 20-20-310-0000 20-20-310-0000 20-20-310-0000 20-20-310-0000 20-20-310-0000 20-20-310-0000 20-20-310-0000 20-20-310-0000 20-20-310-0000 20-20-310-0000 20-20-310-0000 20-20-310-0000 20-20-310-0000 20-20-310-0000 20-20-310-0000 20-20-310-0000 20-20-310-0000 20-20-310-0000 20-20-310-0000 20-20-310-0000 20-20-310-0000 20-20-310-0000 20-310-310000 20-310-310000 20-310-310000000000000000000000000000000 | 1516 W 62ND ST 6156 S ADA ST 5788 S RACINE AVE 5616 S ASHLAND AVE 5650 S ASHLAND AVE 5650 S ASHLAND AVE 5829 S LOOMIS BLVD 1342 W 59TH ST 6154 S ABERDEEN ST 5900 S BISHOP ST 1325 W 59TH ST 5841 S ADE ST 5727 S ASHLAND AVE 5731 S ASHLAND ST 5750 S GREEN ST 1201 W 63RD ST 1203 S WINCHESTER AVE 6716 S CARPENTER ST 6833 S JUSTINE ST 1223 W 63RD ST 1233 W 63RD ST 1233 W 63RD ST 1243 S W 65RD ST 1253 W 63RD ST 1253 W 63RD ST 1263 S W 65RD ST 1275 S S S S S S S S S S S S S S S S S S S | Owned by City | RS-3 RT-4 B1-1 B3-2 B3-2 M1-1 M1-1 RS-3 C1-1 C1-1 C1-1 RS-3 RT-4 PD 1142 PD 1142 RS-3 RS-3 RS-3 RS-3 RS-3 RS-3 RS-3 RS-3 | 16 WEST ENGLEWOOD 16 ENGLEWOOD 16 WEST ENGLEWOOD 16 ENGLEWOOD 16 ENGLEWOOD 16 WEST ENGLEWOOD | Unverified | 11/10/1999 - 7/9/1999 - |
| 20-17-317-038-0000 20-17-320-047-0000 20-18-215-042-0000 20-18-215-042-0000 20-18-215-042-0000 20-18-215-042-0000 20-17-128-005-0000 20-17-128-005-0000 20-17-128-005-0000 20-17-302-003-0000 20-17-302-003-0000 20-17-302-003-0000 20-17-302-003-0000 20-17-115-015-0000 20-17-115-015-0000 20-17-116-009-0000 20-17-116-009-0000 20-17-116-009-0000 20-17-116-009-0000 20-17-116-009-0000 20-17-116-009-0000 20-17-116-009-0000 20-17-116-009-0000 20-17-116-009-0000 20-17-116-009-0000 20-17-116-009-0000 20-17-116-009-0000 20-17-116-009-0000 20-17-116-009-0000 20-17-116-009-0000 20-17-116-009-0000 20-17-116-009-0000 20-17-116-009-0000 20-17-116-009-0000 20-17-116-009-0000 20-17-116-009-0000 20-19-10-009-0000 20-19-10-009-0000 20-20-107-0018-0000 20-20-117-018-0000 20-20-118-016-0000 20-20-118-016-0000 20-20-118-016-0000 20-20-118-016-0000 20-20-118-016-0000 20-20-118-016-0000 20-20-118-016-0000 20-20-118-016-0000 20-20-118-016-0000 20-20-118-016-0000 20-20-118-016-0000 20-20-118-016-0000 20-20-118-016-0000 20-20-118-016-0000 20-20-118-016-0000 20-20-118-016-0000 20-20-118-016-0000 20-20-118-016-0000 20-20-118-016-0000 20-20-118-016-0000 20-20-118-016-0000 20-20-118-016-0000 20-20-118-016-0000 20-20-118-016-0000 | 1516 W 62ND ST 6156 S ADA ST 5788 S RACINE AVE 5616 S ASHLAND AVE 5650 S ASHLAND AVE 5650 S ASHLAND AVE 5829 S LOOMIS BLVD 1342 W 59TH ST 6154 S ABRENDEN ST 5900 S BISHOP ST 1325 W 59TH ST 5635 S ELIZABETH ST 6209 S ADA ST 5727 S ASHLAND AVE 5731 S ASHLAND AVE 5730 S GREEN ST 5750 | Owned by City | RS-3 RT-4 B1-1 B3-2 B3-2 M1-1 M1-1 RS-3 C1-1 C1-1 C1-1 RS-3 RT-4 PD 1142 PD 1142 RS-3 RS-3 RS-3 RS-3 RS-3 C2-2 RS-3 RS-3 RS-3 RS-3 RS-3 RS-3 RS-3 RS-3 | 16 WEST ENGLEWOOD 16 ENGLEWOOD 16 ENGLEWOOD 16 ENGLEWOOD 16 WEST ENGLEWOOD 16 ENGLEWOOD 16 ENGLEWOOD 16 WEST ENGLEWOOD 16 ENGLEWOOD 16 WEST ENGLEWOOD 16 ENGLEWOOD 16 WEST ENGLEWOOD | Unverified | 11/10/1999 - 7/9/1999 - |
| 20-17-317-038-0000 20-17-327-047-0000 20-18-215-045-0000 20-18-215-042-0000 20-18-215-042-0000 20-18-215-042-0000 20-17-128-005-0000 20-17-128-005-0000 20-17-128-005-0000 20-17-302-003-0000 20-17-302-003-0000 20-17-302-003-0000 20-17-315-001-0000 20-17-315-001-0000 20-17-315-001-0000 20-17-315-001-0000 20-17-315-001-0000 20-17-315-001-0000 20-17-315-001-0000 20-17-315-001-0000 20-17-315-001-0000 20-17-315-001-0000 20-17-315-001-0000 20-17-315-001-0000 20-17-315-001-0000 20-17-315-001-0000 20-17-315-001-0000 20-17-315-001-0000 20-17-315-001-0000 20-17-315-001-0000 20-20-310-0000 20-20-310-0000 20-20-310-0000 20-20-310-0000 20-20-310-0000 20-20-310-0000 20-20-310-0000 20-20-310-0000 20-20-310-0000 20-20-310-0000 20-20-310-0000 20-20-310-0000 20-20-310-0000 20-20-310-0000 20-20-310-0000 20-20-310-0000 20-20-310-0000 20-20-310-0000 20-20-310-0000 20-20-310-0000 20-20-310-0000 20-20-310-0000 20-20-310-0000 20-20-310-0000 20-20-310-0000 20-20-310-0000 20-20-310-0000 20-20-310-0000 20-20-310-0000 20-20-310-0000 20-20-310-0000 20-20-310-0000 20-20-310-0000 20-20-310-0000 20-20-310-0000 20-20-310-0000 20-20-310-0000 20-20-310-0000 20-20-310-0000 20-20-310-0000 20-20-310-0000 20-20-310-0000 20-20-310-0000 20-20-310-0000 20-20-310-0000 20-20-310-0000 20-20-310-0000 20-20-310-0000 20-20-310-0000 20-20-310-0000 20-20-310-0000 20-20-310-0000 20-20-310-0000 20-20-310-0000 20-20-310-0000 20-20-310-0000 20-20-310-0000 20-20-310-0000 20-20-310-0000 20-20-310-0000 20-20-310-0000 20-20-310-0000 20-20-310-0000 20-20-310-0000 20-20-310-0000 20-20-310-0000 20-20-310-0000 20-20-310-0000 20-20-310-0000 20-20-310-0000 20-20-310-0000 20-20-310-0000 20-20-310-0000 20-20-310-0000 20-20-310-0000 20-20-310-0000 20-20-310-0000 20-20-310-0000 20-20-310-0000 20-20-310-0000 20-20-310-0000 20-20-310-0000 20-20-310-0000 20-20-310-0000 20-20-310-0000 20-20-310-0000 20-20-310-0000 20-20-310-0000 20-20-310-0000 20-20-310-00000 20-20-310-0000 20-310-310-0000 20-310-310-0000 20-310-310-00000 20-310-310-0000 20-310-310-00000 20-310-310-30000 20-310-3100 | 1516 W 62ND ST 6156 S ADA ST 5788 S RACINE AVE 5616 S ASHLAND AVE 5650 S ASHLAND AVE 5650 S ASHLAND AVE 5650 S ASHLAND AVE 5650 S ASHLAND AVE 5829 S LOOMIS BLVD 1342 W 59TH ST 6154 S ABRENDEN ST 5900 S BISHOP ST 1325 W 59TH ST 5635 S ELIZABETH ST 6209 S ADA ST 5727 S ASHLAND AVE 5731 S ASHLAND AVE 5730 S GREEN ST 5750 | Owned by City | RS-3 RT-4 B1-1 B3-2 B3-2 M1-1 M1-1 RS-3 C1-1 C1-1 C1-1 RS-3 RT-4 PD 1142 PD 1142 PD 1142 RS-3 RS-3 RS-3 RS-3 RS-3 RS-3 RS-3 RS-3 | 16 WEST ENGLEWOOD 16 ENGLEWOOD 16 ENGLEWOOD 16 ENGLEWOOD 16 ENGLEWOOD 16 ENGLEWOOD 16 WEST ENGLEWOOD 16 WEST ENGLEWOOD 16 | Unverified | 11/10/1999 - 7/9/1999 - |
| 20-17-317-038-0000 20-17-320-047-0000 20-18-215-042-0000 20-18-215-042-0000 20-18-215-042-0000 20-18-215-042-0000 20-17-128-005-0000 20-17-128-015-0000 20-17-128-015-0000 20-17-302-003-0000 20-17-302-003-0000 20-17-302-003-0000 20-17-315-015-0000 20-17-315-015-0000 20-17-316-013-0000 20-17-316-013-0000 20-17-316-013-0000 20-17-315-001-0000 20-17-315-001-0000 20-17-315-001-0000 20-17-315-001-0000 20-17-315-001-0000 20-17-315-001-0000 20-17-315-001-0000 20-17-315-001-0000 20-17-315-001-0000 20-17-315-001-0000 20-17-315-001-0000 20-17-315-0000 20-17-315-0000 20-17-315-0000 20-17-315-0000 20-17-315-0000 20-17-315-0000 20-17-315-0000 20-17-315-0000 20-17-315-0000 20-17-315-0000 20-17-315-0000 20-17-315-0000 20-17-315-0000 20-20-309-014-0000 20-20-309-014-0000 20-20-309-014-0000 20-20-309-014-0000 20-20-309-010-0000 20-20-319-010-0000 20-20-319-010-0000 20-20-319-010-0000 20-20-319-010-0000 20-20-310-0000 20-20-310-0000 20-20-310-0000 20-20-310-0000 20-20-310-0000 20-20-310-0000 20-20-310-0000 20-20-310-0000 20-20-31-0000 20-20-31-0000 20-20-31-0000 20-20-31-0000 20-20-31-0000 20-20-31-0000 20-20-31-0000 20-20-31-0000 20-20-31-0000 20-20-31-0000 20-20-31-0000 20-20-31-0000 20-20-31-0000 20-20-31-0000 20-20-31-0000 20-20-31-0000 20-20-31-0000 20-20-31-0000 20-20-31-0000 20-20-31-0000 20-20-31-0000 20-20-31-0000 20-20-31-0000 20-20-31-0000 20-20-31-0000 20-20-31-0000 20-20-31-0000 20-20-31-0000 20-20-31-0000 20-20-31-0000 20-20-31-0000 20-20-31-0000 20-20-31-0000 20-20-31-0000 20-20-31-0000 20-20-31-0000 20-20-31-0000 20-20-31-0000 20-20-31-0000 20-20-31-0000 20-20-31-0000 20-20-31-0000 20-20-31-0000 20-20-31-0000 20-20-31-0000 20-20-31-0000 20-20-31-0000 20-20-31-0000 20-20-31-0000 20-20-31-0000 20-20-31-0000 20-20-31-0000 20-20-31-0000 20-20-31-0000 20-20-31-0000 20-20-31-0000 20-20-31-0000 20-20-31-0000 20-20-31-0000 20-20-31-0000 20-20-31-0000 20-20-31-0000 20-20-31-0000 20-20-31-0000 20-31-00000 20-31-0000000000000000000000000000000000 | 1516 W 62ND ST 6156 S ADA ST 5788 S RACINE AVE 5616 S ASHLAND AVE 5650 S ASHLAND AVE 5650 S ASHLAND AVE 5829 S LOOMIS BLVD 1342 W 59TH ST 6154 S ABENDEEN ST 5900 S BISHOP ST 1325 W 59TH ST 6353 S ELIZABETH ST 6209 S ADA ST 5727 S ASHLAND AVE 5731 S ASHLAND ST 6201 S MARSHFIELD AVE 5750 S S GREEN ST 5750 S GREE | Owned by City | RS-3 RT-4 B1-1 B3-2 B3-2 M1-1 M1-1 RS-3 C1-1 C1-1 C1-1 RS-3 RT-4 PD 1142 PD 1142 PD 1142 RS-3 RS-3 RS-3 RS-3 RS-3 RS-3 RS-3 RS-3 | 16 WEST ENGLEWOOD 16 ENGLEWOOD 16 ENGLEWOOD 16 ENGLEWOOD 16 ENGLEWOOD 16 WEST ENGLEWOOD 16 NEW CITY 16 NEW CITY 16 NEW CITY 16 ENGLEWOOD 16 ENGLEWOOD | Unverified | 11/10/1999 - 7/9/1999 - |
| 20-17-317-038-0000 20-17-320-047-0000 20-18-215-045-0000 20-18-215-042-0000 20-18-215-042-0000 20-18-215-042-0000 20-17-128-005-0000 20-17-128-005-0000 20-17-138-005-0000 20-17-303-0000 20-17-303-0000 20-17-303-0000 20-17-315-015-0000 20-17-315-015-0000 20-17-315-001-0000 20-17-315-001-0000 20-17-315-001-0000 20-17-315-001-0000 20-17-315-001-0000 20-17-315-001-0000 20-17-315-001-0000 20-17-315-001-0000 20-17-315-001-0000 20-17-315-001-0000 20-17-315-001-0000 20-17-315-001-0000 20-17-315-001-0000 20-17-315-001-0000 20-17-315-001-0000 20-17-315-001-0000 20-17-315-001-0000 20-17-315-001-0000 20-17-315-001-0000 20-17-315-001-0000 20-17-315-001-0000 20-17-315-001-0000 20-17-315-001-0000 20-17-315-001-0000 20-17-315-001-0000 20-20-309-011-0000 20-20-309-011-0000 20-20-309-011-0000 20-20-309-011-0000 20-20-309-011-0000 20-20-318-016-0000 20-20-318-016-0000 20-20-318-016-0000 20-20-318-016-0000 20-07-315-034-0000 20-07-315-034-0000 20-07-315-034-0000 20-07-315-034-0000 20-07-315-036-0000 20-07-315-036-0000 20-07-315-036-0000 20-07-315-036-0000 20-07-315-036-0000 20-07-315-036-0000 20-07-315-036-0000 20-07-315-036-0000 20-07-315-036-0000 20-17-323-005-0000 20-17-323-005-0000 20-17-323-005-0000 20-17-323-005-0000 20-17-323-005-0000 20-17-323-005-0000 20-17-323-005-0000 20-17-323-005-0000 20-17-323-005-0000 20-17-323-005-0000 20-17-323-005-0000 20-17-323-005-0000 20-17-323-005-0000 20-17-323-005-0000 20-17-323-005-0000 20-17-323-005-0000 20-17-323-005-0000 20-17-323-005-0000 20-17-323-005-0000 20-17-323-005-0000 20-17-323-005-0000 20-17-323-005-0000 20-17-323-005-0000 20-17-323-005-0000 20-17-323-005-0000 20-17-323-005-0000 20-17-323-005-0000 20-17-323-005-0000 20-17-323-005-0000 20-17-323-005-0000 20-17-323-005-0000 20-17-323-005-0000 20-17-323-005-0000 20-17-323-005-0000 20-17-323-005-0000 20-17-323-005-0000 20-17-323-005-0000 20-17-300-00000 20-17-300-00000 20-17-300-0000000000000000000000000000000 | 1516 W 62ND ST 6156 S ADA ST 5788 S RACINE AVE 5616 S ASHLAND AVE 5650 S ASHLAND AVE 5650 S ASHLAND AVE 5829 S LOOMIS BLVD 1342 W 59TH ST 6154 S ABERDEEN ST 5900 S BISHOP ST 1325 W 59TH ST 5841 S ADB ST 5635 S ELIZABETH ST 6209 S ADA ST 5727 S ASHLAND AVE 5731 S ASHLAND ST 6201 S MARSHFIELD AVE 5750 S GREEN ST 5750 S GREEN ST 1201 W 63RD ST 1201 W 63RD ST 1201 W 63RD ST 1201 W 63RD ST 1203 S WINCHESTER AVE 6716 S CARPENTER ST 6833 S JUSTINE ST 1223 W 63RD ST 6833 S JUSTINE ST 1223 W 63RD ST 6833 S MAY ST 6823 S MAY ST 6823 S MAY ST 6823 S MAY ST 6823 S MAY ST 6425 S ASHLAND AVE 1038 W 69TH ST 6539 S JUSTINE ST 1144 W MARQUETTE RD 6604 S JUSTINE ST 1415 S SEELEY AVE 5230 S ASHLAND AVE 5345 S WINCHESTER RVE 5345 S SPAULINA ST 810 W 60TH ST 807 W 61ST ST 807 W 61ST ST 807 W 61ST ST 807 S S HALSTED ST 905 S HALSTED ST 935 W 99TH ST | Owned by City | RS-3 RT-4 B1-1 B3-2 B3-2 M1-1 M1-1 RS-3 C1-1 C1-1 C1-1 RS-3 RT-4 PD 1142 PD 1142 RS-3 RS-3 RS-3 RS-3 RS-3 RS-3 RS-3 RS-3 | 16 WEST ENGLEWOOD 16 ENGLEWOOD 16 WEST ENGLEWOOD 16 ENGLEWOOD | Unverified | 11/10/1999 - 7/9/1999 - |
| 20-17-317-038-0000 20-17-327-047-0000 20-18-215-042-0000 20-18-215-042-0000 20-18-215-042-0000 20-18-215-042-0000 20-17-128-005-0000 20-17-128-015-0000 20-17-128-015-0000 20-17-30-0000 20-17-30-0000 20-17-30-0000 20-17-30-0000 20-17-315-001-0000 20-17-315-001-0000 20-17-315-001-0000 20-17-315-001-0000 20-17-315-001-0000 20-17-315-001-0000 20-17-315-001-0000 20-17-315-001-0000 20-17-315-001-0000 20-17-315-001-0000 20-17-315-001-0000 20-17-315-001-0000 20-17-315-001-0000 20-17-315-001-0000 20-17-315-001-0000 20-17-315-001-0000 20-17-315-001-0000 20-17-315-001-0000 20-20-107-002-0000 20-20-107-002-0000 20-20-20-20-0000 20-20-20-20-0000 20-20-20-20-0000 20-20-20-20-0000 20-20-20-20-0000 20-20-20-20-0000 20-20-20-30-0000 20-20-21-0000 20-20-21-0000 20-20-31-0000 20-20-31-0000 20-20-31-0000 20-20-31-0000 20-20-31-0000 20-20-31-0000 20-20-31-0000 20-20-31-0000 20-20-31-0000 20-20-31-0000 20-20-31-0000 20-20-31-0000 20-20-31-0000 20-20-31-0000 20-20-31-0000 20-20-31-0000 20-20-31-0000 20-20-31-0000 20-20-31-0000 20-20-31-0000 20-20-31-0000 20-20-31-0000 20-20-31-0000 20-20-31-0000 20-20-31-0000 20-20-31-0000 20-20-31-0000 20-20-31-0000 20-31-30-0000 20-31-30-0000 20-31-30-0000 20-31-30-0000 20-31-30-00000 20-31-30-00000 20-31-30-00000 20-31-30-00000 20-31-30-00000 20-31-30-0000000 20-31-30-00000000 20-31-30-0000000000 20-31-30-0000000000000000000000000000000 | 1516 W 62ND ST 6156 S ADA ST 5758 S RACINE AVE 5616 S ASHLAND AVE 5650 S ASHLAND AVE 5650 S ASHLAND AVE 5829 S LOOMIS BLVD 1342 W 59TH ST 6154 S ABERDEEN ST 5900 S BISHOP ST 1325 W 59TH ST 6541 S ADE ST 5757 S ASHLAND AVE 5731 S ASHLAND AVE 6731 S ASHLAND AVE 6735 S ASHLAND AVE 6735 S ASHLAND AVE 6735 S ASHLAND ST 6735 S ASHLAND ST 6735 S ASHLAND ST 5750 S GREEN ST 5760 S MORGAN ST 1201 W 63RD ST 1201 W 63RD ST 1201 W 63RD ST 1203 W 63RD ST 1203 W 63RD ST 6732 S WINCHESTER AVE 6716 S CARPENTER ST 6833 S JUSTINE ST 1223 W 63RD ST 6338 S RACINE AVE 6559 S MAY ST 6423 S ASHLAND AVE 1038 W 69TH ST 1043 S ASHLAND AVE 1038 W 69TH ST 1043 S ASHLAND AVE 10530 S JUSTINE ST 1144 W MARQUETTE RD 6604 S JUSTINE ST 1144 W MARQUETTE RD 6604 S JUSTINE ST 1145 S SEELEY AVE 5230 S ASHLAND AVE 5315 S PAULINA ST 810 W 60TH ST 807 W 61ST ST | Owned by City | RS-3 RT-4 B1-1 B3-2 B3-2 M1-1 M1-1 RS-3 C1-1 C1-1 C1-1 RS-3 RT-4 PD 1142 PD 1142 PD 1142 RS-3 RS-3 RS-3 RS-3 RS-3 RS-3 RS-3 RS-3 | 16 WEST ENGLEWOOD 16 ENGLEWOOD 16 ENGLEWOOD 16 ENGLEWOOD 16 WEST ENGLEWOOD 16 ENGLEWOOD 16 ENGLEWOOD 16 ENGLEWOOD 16 ENGLEWOOD 16 ENGLEWOOD 16 WEST ENGLEWOOD 16 ENGLEWOOD | Unverified | 11/10/1999 - 7/9/1999 |
| 20-17-317-038-0000 20-17-320-047-0000 20-18-215-045-0000 20-18-215-042-0000 20-18-215-042-0000 20-18-215-042-0000 20-17-128-005-0000 20-17-128-005-0000 20-17-138-005-0000 20-17-303-0000 20-17-303-0000 20-17-303-0000 20-17-315-015-0000 20-17-315-015-0000 20-17-315-001-0000 20-17-315-001-0000 20-17-315-001-0000 20-17-315-001-0000 20-17-315-001-0000 20-17-315-001-0000 20-17-315-001-0000 20-17-315-001-0000 20-17-315-001-0000 20-17-315-001-0000 20-17-315-001-0000 20-17-315-001-0000 20-17-315-001-0000 20-17-315-001-0000 20-17-315-001-0000 20-17-315-001-0000 20-17-315-001-0000 20-17-315-001-0000 20-17-315-001-0000 20-17-315-001-0000 20-17-315-001-0000 20-17-315-001-0000 20-17-315-001-0000 20-17-315-001-0000 20-17-315-001-0000 20-20-309-011-0000 20-20-309-011-0000 20-20-309-011-0000 20-20-309-011-0000 20-20-309-011-0000 20-20-318-016-0000 20-20-318-016-0000 20-20-318-016-0000 20-20-318-016-0000 20-07-315-034-0000 20-07-315-034-0000 20-07-315-034-0000 20-07-315-034-0000 20-07-315-036-0000 20-07-315-036-0000 20-07-315-036-0000 20-07-315-036-0000 20-07-315-036-0000 20-07-315-036-0000 20-07-315-036-0000 20-07-315-036-0000 20-07-315-036-0000 20-17-323-005-0000 20-17-323-005-0000 20-17-323-005-0000 20-17-323-005-0000 20-17-323-005-0000 20-17-323-005-0000 20-17-323-005-0000 20-17-323-005-0000 20-17-323-005-0000 20-17-323-005-0000 20-17-323-005-0000 20-17-323-005-0000 20-17-323-005-0000 20-17-323-005-0000 20-17-323-005-0000 20-17-323-005-0000 20-17-323-005-0000 20-17-323-005-0000 20-17-323-005-0000 20-17-323-005-0000 20-17-323-005-0000 20-17-323-005-0000 20-17-323-005-0000 20-17-323-005-0000 20-17-323-005-0000 20-17-323-005-0000 20-17-323-005-0000 20-17-323-005-0000 20-17-323-005-0000 20-17-323-005-0000 20-17-323-005-0000 20-17-323-005-0000 20-17-323-005-0000 20-17-323-005-0000 20-17-323-005-0000 20-17-323-005-0000 20-17-323-005-0000 20-17-300-00000 20-17-300-00000 20-17-300-0000000000000000000000000000000 | 1516 W 62ND ST 6156 S ADA ST 5788 S RACINE AVE 5616 S ASHLAND AVE 5650 S ASHLAND AVE 5650 S ASHLAND AVE 5829 S LOOMIS BLVD 1342 W 59TH ST 6154 S ABERDEEN ST 5900 S BISHOP ST 1325 W 59TH ST 5841 S ADB ST 5635 S ELIZABETH ST 6209 S ADA ST 5727 S ASHLAND AVE 5731 S ASHLAND ST 6201 S MARSHFIELD AVE 5750 S GREEN ST 5750 S GREEN ST 1201 W 63RD ST 1201 W 63RD ST 1201 W 63RD ST 1201 W 63RD ST 1203 S WINCHESTER AVE 6716 S CARPENTER ST 6833 S JUSTINE ST 1223 W 63RD ST 6833 S JUSTINE ST 1223 W 63RD ST 6833 S MAY ST 6823 S MAY ST 6823 S MAY ST 6823 S MAY ST 6823 S MAY ST 6425 S ASHLAND AVE 1038 W 69TH ST 6539 S JUSTINE ST 1144 W MARQUETTE RD 6604 S JUSTINE ST 1415 S SEELEY AVE 5230 S ASHLAND AVE 5345 S WINCHESTER RVE 5345 S SPAULINA ST 810 W 60TH ST 807 W 61ST ST 807 W 61ST ST 807 W 61ST ST 807 S S HALSTED ST 905 S HALSTED ST 935 W 99TH ST | Owned by City | RS-3 RT-4 B1-1 B3-2 B3-2 M1-1 M1-1 RS-3 C1-1 C1-1 C1-1 RS-3 RT-4 PD 1142 PD 1142 RS-3 RS-3 RS-3 RS-3 RS-3 RS-3 RS-3 RS-3 | 16 WEST ENGLEWOOD 16 ENGLEWOOD 16 WEST ENGLEWOOD 16 ENGLEWOOD | Unverified | 11/10/1999 - 7/9/1999 - |

| 20-16-300-016-0000 20-17-404-014-0000 | | | | | | |
|---------------------------------------------------------------------------------------------------------------------------------------------------------------------------------------------------------------------------------------------------------------------------------------------------------------------------------------------------------------------------------------------------------------------------------------------------------------------------------------------------------------------------------------------------------------------------------------------------------------------------------------------------------------------------------------------------------------------------------------------------------------------------------------------------------------------------------------------------------------------------------------------------------------------------------------------------------------------------------------------------------------------------------------------------------------|-------------------------------------------------------------------------------------------------------------------------------------------------------------------------------------------------------------------------------------------------------------------------------------------------------------------------------------------------------------------------------------------------------------------------------------------------------------------------------------------------------------------------------------------------------------------------------------------------------------------------------------------------------------------------------------------------------------------------------------------------------------------------------------------------------------------------------------------------------------------------------------------------------------------------------------------------------------------------------------------------------------------------------------------------------------------------------------------------------------------------------------------------------------------------------------------------------------------------------------------------------------------------------------------------------------------------------------------------------------------------------------------------------------------------------------------------------------------------------------------------------------------------------------------------------------------------------------------------------------------------------------------------------------------------------------------------------------------------------------------------------------------------------------------------------------------------------------------------------------------------------------------------------------------------------------------------------------------------------------------------------------------------------------------------------------------------------------------------------------------------------|---------------------------------------------------------------------------------------------------------------------------------------------------------------------------------------------------------------------------------------------------------------------------------------------------------------------------------------------------------------------------------------------------------------------------------------------------------------------------------------------------------------------------------------------------------------------------------------------------------------------------------------------------------------------------------------------------------------------------------------------------------------------------------------------------------------------------------------------------------------------------------------------------------------------------------------------------------------------------------------------------------------------------------------------------------------------------------------------------------------------------------------------------------------------------------------------|----------------------------------------------------------------------------------------------------------------------------------------------|---------------------------------------------------------------------------------------------------------------------------------------------------------------------------------------------------------------------------------------------------------------------------------------------------------------------------------------------------------------------------------------------------------------------------------------------------------------------------------------------------------------------------------------------------------------------------------------------------------------------------------------------------------------------------------------------------------------------------------------------------------------------------------------------------------------------------------------------------------------------------------------------------------------------------------------------------------------------------------------------------------------------------------------------------------------------------------------------------------------------------------------------------------------------------------------------------------------------------------------------|---------------------------------------------------------------------------------------------------------------------------------------------------------------------------------------------------------------------------------------------------------------------------------------------------------------------------------------------------------------------------------------------------------------------------------------------------------------------------------------------------------------------------------------------------------------------------------------------------------------------------------------------------------------------------------------------------------------------------------------------------------------------------------------------------------------------------------------------------------------------------------------------------------------------------------------------------------------------------------------------------------------------------------------------------------------------------------------------------------------------------------------------------------------------------------------------------------------------------------------------------------------------------------------------------------------------------------------------------------------------------------------------------------------------------------------------------------------------------------------------------------------------------------------------------------------------------------------------------------------------------------------------------------------------------------------------------------------------------------------------------------------------------------------------------------------------------------------------------------------------------------------------------------------------------------|---------------------------|
| | 5943 S HALSTED ST | Owned by City - | B2-2 | 16 ENGLEWOOD | Unverified | |
| | 5929 S MORGAN ST | Owned by City - | RS-3 | 16 ENGLEWOOD | Unverified | |
| 20-20-213-015-0000 | 6447 S SANGAMON ST | Owned by City - | RT-4 | 16 ENGLEWOOD | Unverified | |
| 20-17-423-057-0000 | 806 W 63RD ST | Owned by City - | PD 1227 | 16 ENGLEWOOD | Unverified | |
| 20-17-423-049-0000 | 6132 S HALSTED ST | Owned by City - | B2-2 | 16 ENGLEWOOD | Unverified | |
| 20-16-315-101-0000 | 751 W 61ST ST | Owned by City - | B2-2 | 16 ENGLEWOOD | Unverified | |
| 20-16-315-097-0000 | 751 W 61ST ST | | B2-2 | 16 ENGLEWOOD | Unverified | |
| | | Owned by City - | | | | - |
| 20-16-315-094-0000 | 751 W 61ST ST | Owned by City - | B2-2 | 16 ENGLEWOOD | Unverified | - |
| 20-17-414-042-0000 | 6050 S GREEN ST | Owned by City - | RS-3 | 16 ENGLEWOOD | Unverified | - |
| 20-16-308-010-0000 | 735 W 60TH PL | Owned by City - | RS-3 | 16 ENGLEWOOD | Unverified | - |
| 20-17-425-033-0000 | 6242 S ABERDEEN ST | Owned by City - | RS-3 | 16 ENGLEWOOD | Partially Verified | 4/9/1975 - |
| 20-17-106-026-0000 | 5530 S ELIZABETH ST | Owned by City - | RS-3 | 16 WEST ENGLEWOOD | Partially Verified | 10/1/1973 - |
| 20-17-410-016-0000 | 6043 S ABERDEEN ST | Owned by City - | RS-3 | 16 ENGLEWOOD | Verified | 7/6/2006 - |
| 20-16-315-093-0000 | 751 W 61ST ST | Owned by City - | B2-2 | 16 ENGLEWOOD | Verified | 8/8/2006 - |
| 20-07-423-031-0000 | 5316 S ASHLAND AVE | Owned by City - | C1-2 | 16 NEW CITY | Verified | 12/27/1999 - |
| 20-17-116-015-0000 | 5743 S ASHLAND AVE | Owned by City - | PD 1142 | 16 WEST ENGLEWOOD | Verified | 4/17/2002 - |
| 20-17-414-013-0000 | | | RS-3 | | | 4/17/2002 |
| | 6031 S PEORIA ST | Owned by City - | | 16 ENGLEWOOD | Partially Verified | - |
| 20-16-307-032-0000 | 6016 S UNION AVE | Owned by City - | RS-3 | 16 ENGLEWOOD | Partially Verified | |
| 20-07-431-002-0000 | 5403 S MARSHFIELD AVE | Owned by City - | RS-3 | 16 NEW CITY | Verified | 2/13/1983 - |
| 20-16-321-050-0000 | 625 W 62ND ST | Owned by City - | RS-3 | 16 ENGLEWOOD | Partially Verified | - |
| 20-16-321-055-0000 | 608 W 62ND ST | Owned by City - | RS-3 | 16 ENGLEWOOD | Partially Verified | - |
| 20-16-318-020-0000 | 725 W 61ST PL | Owned by City - | RS-3 | 16 ENGLEWOOD | Partially Verified | |
| 20-17-423-048-0000 | 6130 S HALSTED ST | Owned by City - | B2-2 | 16 ENGLEWOOD | Partially Verified | - |
| 20-16-308-007-0000 | 741 W 60TH PL | Owned by City - | RS-3 | 16 ENGLEWOOD | Partially Verified | - |
| 20-17-406-032-0000 | 5922 S GREEN ST | Owned by City - | RS-3 | 16 ENGLEWOOD | Partially Verified | |
| 20-17-423-013-0000 | 6137 S GREEN ST | Owned by City - | C1-2 | 16 ENGLEWOOD | Partially Verified | |
| 20-07-412-004-0000 | 5209 S WOOD ST | Owned by City - | RS-3 | 16 NEW CITY | Verified | 2/18/2004 - |
| 20-17-117-006-0000 | | | RS-3 | | Verified | |
| | 5715 S JUSTINE ST | Owned by City - | | 16 WEST ENGLEWOOD | | 10/8/1997 - |
| 20-17-305-003-0000 | 1319 W 59TH ST | Owned by City - | C1-1 | 16 WEST ENGLEWOOD | Unverified | - |
| 20-17-102-035-0000 | 1459 W GARFIELD BLVD | Owned by City - | RT-4 | 16 WEST ENGLEWOOD | Unverified | - |
| 20-17-102-037-0000 | 5519 S LAFLIN ST | Owned by City - | RS-3 | 16 WEST ENGLEWOOD | Unverified | - |
| 20-17-103-012-0000 | 5525 S BISHOP ST | Owned by City - | RS-3 | 16 WEST ENGLEWOOD | Unverified | |
| 20-17-103-027-0000 | 5532 S LOOMIS BLVD | Owned by City - | RS-3 | 16 WEST ENGLEWOOD | Unverified | = = |
| 20-17-408-034-0000 | 6036 S MAY ST | Owned by City - | RS-3 | 16 ENGLEWOOD | Unverified | |
| 20-17-308-041-0000 | 1538 W 61ST ST | Owned by City - | RS-3 | 16 WEST ENGLEWOOD | Unverified | |
| 20-17-129-020-0000 | 1310 W 59TH ST | Owned by City - | M1-1 | 16 WEST ENGLEWOOD | Unverified | |
| 20-17-129-020-0000 | 5545 S RACINE AVE | | B3-2 | 16 ENGLEWOOD | Unverified | |
| 20-17-425-030-0000 | 6236 S ABERDEEN ST | | | | Unverified | |
| | | Owned by City - | RS-3 | 16 ENGLEWOOD | | - |
| 20-17-426-018-0000 | 6200 S CARPENTER ST | Owned by City - | RS-3 | 16 ENGLEWOOD | Unverified | - |
| 20-17-426-019-0000 | 6202 S CARPENTER ST | Owned by City - | RS-3 | 16 ENGLEWOOD | Unverified | - |
| 20-17-116-007-0000 | 5721 S ASHLAND AVE | Owned by City - | PD 1142 | 16 WEST ENGLEWOOD | Unverified | - |
| 20-17-116-008-0000 | 5727 S ASHLAND AVE | Owned by City - | PD 1142 | 16 WEST ENGLEWOOD | Unverified | - |
| 20-17-400-046-0000 | 5958 S MAY ST | Owned by City - | RS-3 | 16 ENGLEWOOD | Unverified | = = |
| 20-18-214-035-0000 | 5630 S MARSHFIELD AVE | Owned by City - | RS-3 | 16 WEST ENGLEWOOD | Unverified | - |
| 20-18-215-015-0000 | 5637 S MARSHFIELD AVE | Owned by City - | RS-3 | 16 WEST ENGLEWOOD | Unverified | _ |
| 20-17-402-023-0000 | 5945 S ABERDEEN ST | Owned by City - | RS-3 | 16 ENGLEWOOD | Unverified | |
| 20-17-116-014-0000 | 5741 S ASHLAND AVE | | PD 1142 | 16 WEST ENGLEWOOD | Unverified | |
| | | Owned by City - | | | | |
| 20-17-122-016-0000 | 5741 S THROOP ST | Owned by City - | RS-3 | 16 WEST ENGLEWOOD | Unverified | - |
| 20-07-418-015-0000 | 5339 S WOLCOTT AVE | Owned by City - | RS-3 | 16 NEW CITY | Unverified | - |
| 20-07-422-041-0000 | 5344 S MARSHFIELD AVE | Owned by City - | RS-3 | 16 NEW CITY | Unverified | - |
| 20-07-423-004-0000 | 5309 S MARSHFIELD AVE | Owned by City - | RS-3 | 16 NEW CITY | Unverified | - |
| 20-07-409-020-0000 | 5249 S WINCHESTER AVE | Owned by City - | RS-3 | 16 NEW CITY | Unverified | - |
| 20-07-410-022-0000 | 5259 S WOLCOTT AVE | Owned by City - | RS-3 | 16 NEW CITY | Unverified | - |
| 20-17-220-002-0000 | 5705 S MORGAN ST | Owned by City - | RS-3 | 16 ENGLEWOOD | Unverified | - |
| 20-17-225-030-0000 | 1102 W 59TH ST | Owned by City - | RS-3 | 16 ENGLEWOOD | Unverified | _ |
| 20-17-226-038-0000 | 1040 W 59TH ST | Owned by City - | B3-1 | 16 ENGLEWOOD | Unverified | |
| 20-08-316-018-0000 | 5410 S JUSTINE ST | Owned by City - | RS-3 | 16 NEW CITY | Unverified | |
| | 6743 S RACINE AVE | | | 16 ENGLEWOOD | | |
| 20-20-400-018-0000 20-20-209-002-0000 | | Owned by City - | RS-3 | | Unverified | - |
| | 6407 S MAY ST | Owned by City - | RS-3 | 16 ENGLEWOOD | Unverified | - |
| 20-19-406-018-0000 | 6739 S PAULINA ST | Owned by City - | RS-3 | 16 WEST ENGLEWOOD | Unverified | - |
| 20-20-107-004-0000 | | | | | | |
| | 1219 W 63RD ST | Owned by City - | C1-2 | 16 WEST ENGLEWOOD | Unverified | |
| 20-20-109-008-0000 | 6419 S JUSTINE ST | | RS-3 | 16 WEST ENGLEWOOD | Unverified Unverified | - - |
| 20-20-109-008-0000 20-20-115-036-0000 | | Owned by City - | | | Unverified | |
| | 6419 S JUSTINE ST | Owned by City - Owned by City - | RS-3 | 16 WEST ENGLEWOOD | Unverified Unverified | |
| 20-20-115-036-0000 | 6419 S JUSTINE ST 6530 S LOOMIS BLVD | Owned by City - Owned by City - Owned by City - Owned by City - | RS-3 RT-4 | 16 WEST ENGLEWOOD 16 WEST ENGLEWOOD | Unverified Unverified Unverified | |
| 20-20-115-036-0000 20-20-117-002-0000 20-20-202-040-0000 | 6419 S JUSTINE ST 6530 S LOOMIS BLVD 6603 S JUSTINE ST 6323 S ABERDEEN ST | Owned by City - | RS-3 RT-4 RS-3 RS-3 | 16 WEST ENGLEWOOD 16 WEST ENGLEWOOD 16 WEST ENGLEWOOD 16 ENGLEWOOD | Unverified Unverified Unverified Unverified Unverified | |
| 20-20-115-036-0000 20-20-117-002-0000 20-20-202-040-0000 20-20-116-031-0000 | 6419 S JUSTINE ST 6530 S LOOMIS BLVD 6603 S JUSTINE ST 6323 S ABERDEEN ST 6640 S JUSTINE ST | Owned by City - | RS-3 RT-4 RS-3 RS-3 RS-3 | 16 WEST ENGLEWOOD 16 WEST ENGLEWOOD 16 WEST ENGLEWOOD 16 ENGLEWOOD 16 WEST ENGLEWOOD | Unverified Unverified Unverified Unverified Unverified Verified | |
| 20-20-115-036-0000 20-20-117-002-0000 20-20-202-040-0000 20-20-116-031-0000 20-19-207-002-0000 | 6419 S JUSTINE ST 6530 S LOOMIS BLVD 6603 S JUSTINE ST 6323 S ABERDEEN ST 6640 S JUSTINE ST 1607 W 63RD ST | Owned by City - | RS-3 RT-4 RS-3 RS-3 RS-3 C1-2 | 16 WEST ENGLEWOOD 16 WEST ENGLEWOOD 16 WEST ENGLEWOOD 16 ENGLEWOOD 16 WEST ENGLEWOOD 16 WEST ENGLEWOOD | Unverified Unverified Unverified Unverified Unverified Verified Verified | 4/30/2018 - 6/4/1967 - |
| 20-20-115-036-0000 20-20-117-002-0000 20-20-202-040-0000 20-20-116-031-0000 20-19-207-002-0000 20-17-130-024-0000 | 6419 S JUSTINE ST 6530 S LOOMIS BLVD 6603 S JUSTINE ST 6323 S ABERDEEN ST 6640 S JUSTINE ST 1607 W 63RD ST 5830 S ELIZABETH ST | Owned by City | RS-3 RT-4 RS-3 RS-3 RS-3 C1-2 M1-1 | 16 WEST ENGLEWOOD 16 WEST ENGLEWOOD 16 ENGLEWOOD 16 WEST ENGLEWOOD 16 WEST ENGLEWOOD 16 WEST ENGLEWOOD 16 WEST ENGLEWOOD | Unverified Unverified Unverified Unverified Unverified Verified Verified Unverified | |
| 20-20-115-036-0000 20-20-117-002-0000 20-20-202-040-0000 20-20-116-031-0000 20-19-207-002-0000 20-17-130-024-0000 20-20-402-007-0000 | 6419 S JUSTINE ST 6530 S LOOMIS BLVD 6603 S JUSTINE ST 6323 S ABERDEEN ST 6640 S JUSTINE ST 1607 W 63RD ST 5830 S EULZABETH ST 6719 S ABERDEEN ST | Owned by City | RS-3 RT-4 RS-3 RS-3 RS-3 C1-2 M1-1 RS-3 | 16 WEST ENGLEWOOD 16 WEST ENGLEWOOD 16 WEST ENGLEWOOD 16 ENGLEWOOD 16 WEST ENGLEWOOD 16 WEST ENGLEWOOD 16 WEST ENGLEWOOD 16 ENGLEWOOD | Unverified Unverified Unverified Unverified Unverified Verified Verified Unverified Unverified | |
| 20-20-115-036-0000 20-20-117-002-0000 20-20-202-040-0000 20-20-116-031-0000 20-19-207-002-0000 20-17-130-024-0000 20-20-402-007-0000 20-20-402-007-0000 | 6419 S JUSTINE ST 6530 S LOOMIS BLVD 6603 S JUSTINE ST 6323 S ABERDEEN ST 6640 S JUSTINE ST 1607 W 63RD ST 5830 S EUZABETH ST 6719 S ABERDEEN ST 6452 S BISHOP ST | Owned by City | RS-3 RT-4 RS-3 RS-3 RS-3 C1-2 M1-1 RS-3 RS-3 | 16 WEST ENGLEWOOD 16 WEST ENGLEWOOD 16 ENGLEWOOD 16 ENGLEWOOD 16 WEST ENGLEWOOD 16 WEST ENGLEWOOD 16 WEST ENGLEWOOD 16 ENGLEWOOD 16 ENGLEWOOD 16 ENGLEWOOD 16 WEST ENGLEWOOD | Unverified Unverified Unverified Unverified Verified Verified Verified Unverified Unverified Unverified Unverified | |
| 20-20-115-036-0000 20-20-117-002-0000 20-20-20-040-0000 20-20-116-031-0000 20-19-207-002-0000 20-17-130-024-0000 20-20-402-007-0000 20-20-110-044-0000 20-07-412-008-0000 | 6419 S JUSTINE ST 6530 S LOOMIS BLVD 6603 S JUSTINE ST 6323 S ABERDEEN ST 6640 S JUSTINE ST 1607 W 63RD ST 5830 S ELIZABETH ST 6719 S ABERDEEN ST 6452 S BISHOP ST 5219 S WOOD ST | Owned by City | RS-3 RT-4 RS-3 RS-3 RS-3 C1-2 M1-1 RS-3 RS-3 RS-3 | 16 WEST ENGLEWOOD 16 WEST ENGLEWOOD 16 WEST ENGLEWOOD 16 ENGLEWOOD 16 WEST ENGLEWOOD 16 WEST ENGLEWOOD 16 WEST ENGLEWOOD 16 ENGLEWOOD 16 ENGLEWOOD 16 OKST ENGLEWOOD 16 WEST ENGLEWOOD | Unverified Unverified Unverified Unverified Unverified Verified Verified Unverified Unverified Unverified Unverified Unverified Unverified Unverified Unverified | |
| 20-20-115-036-0000 20-20-117-002-0000 20-20-20-040-0000 20-20-116-031-0000 20-19-207-002-0000 20-11-130-024-0000 20-20-402-007-0000 20-20-110-044-0000 20-07-412-008-0000 20-17-213-024-0000 | 6419 S JUSTINE ST 6530 S LOOMIS BLVD 6603 S JUSTINE ST 6323 S ABERDEEN ST 6640 S JUSTINE ST 1607 W 63RD ST 5830 S EUZABETH ST 6719 S ABERDEEN ST 6452 S BISHOP ST 5219 S WOOD ST 5624 S PEORIA ST | Owned by City | RS-3 RT-4 RS-3 RS-3 RS-3 C1-2 M1-1 RS-3 RS-3 RS-3 | 16 WEST ENGLEWOOD 16 WEST ENGLEWOOD 16 WEST ENGLEWOOD 16 ENGLEWOOD 16 WEST ENGLEWOOD 16 WEST ENGLEWOOD 16 WEST ENGLEWOOD 16 ENGLEWOOD 16 ENGLEWOOD 16 ENGLEWOOD 16 ENGLEWOOD 16 NEST ENGLEWOOD 16 NEST ENGLEWOOD | Unverified Unverified Unverified Unverified Unverified Verified Verified Verified Unverified Unverified Unverified Unverified Unverified Unverified Unverified Partially Verified | |
| 20-20-115-036-0000 20-20-117-002-0000 20-20-20-20-400-0000 20-20-20-20-400-0000 20-17-130-024-0000 20-17-130-024-0000 20-20-412-008-0000 20-07-412-008-0000 20-17-213-024-0000 20-17-301-002-0000 | 6419 S JUSTINE ST 6530 S LOOMIS BLVD 6603 S JUSTINE ST 6323 S ABERDEEN ST 6640 S JUSTINE ST 1607 W 63RD ST 5830 S ELIZABETH ST 6719 S ABERDEEN ST 6452 S BISHOP ST 5219 S WOOD ST 5624 S PEORIA ST 1523 W 59TH ST | Owned by City | RS-3 RT-4 RS-3 RS-3 RS-3 C1-2 M1-1 RS-3 RS-3 RS-3 RS-3 RS-3 | 16 WEST ENGLEWOOD 16 WEST ENGLEWOOD 16 ENGLEWOOD 16 ENGLEWOOD 16 WEST ENGLEWOOD 16 WEST ENGLEWOOD 16 WEST ENGLEWOOD 16 ENGLEWOOD 16 ENGLEWOOD 16 ENGLEWOOD 16 WEST ENGLEWOOD 16 OF TENGLEWOOD 16 OF TENGLEWOOD 16 OF TENGLEWOOD 16 OF TENGLEWOOD 16 WEST ENGLEWOOD 16 WEST ENGLEWOOD | Unverified Unverified Unverified Unverified Unverified Verified Verified Verified Unverified Unverified Unverified Unverified Unverified Partially Verified Partially Verified | |
| 20-20-115-036-0000 20-20-117-002-0000 20-20-20-040-0000 20-20-116-031-0000 20-19-207-002-0000 20-17-130-024-0000 20-20-402-007-0000 20-20-110-044-0000 20-07-412-008-0000 20-17-213-024-0000 20-17-301-002-00000 20-07-423-035-0000 | 6419 S JUSTINE ST 6530 S LOOMIS BLVD 6603 S JUSTINE ST 6323 S ABERDEEN ST 6640 S JUSTINE ST 1607 W 63RD ST 5830 S ELIZABETH ST 6719 S ABERDEEN ST 6452 S BISHOP ST 5219 S WOOD ST 5624 S PEORIA ST 1523 W 59TH ST 5314 S ASHLAND AVE | Owned by City | RS-3 RT-4 RS-3 RS-3 C1-2 M1-1 RS-3 RS-3 RS-3 RS-3 RS-3 | 16 WEST ENGLEWOOD 16 WEST ENGLEWOOD 16 WEST ENGLEWOOD 16 ENGLEWOOD 16 WEST ENGLEWOOD 16 WEST ENGLEWOOD 16 WEST ENGLEWOOD 16 ENGLEWOOD 16 ENGLEWOOD 16 WEST ENGLEWOOD 16 NEW CITY 16 ENGLEWOOD 16 WEST ENGLEWOOD 16 NEW CITY | Unverified Unverified Unverified Unverified Unverified Verified Verified Unverified Partially Verified Unverified | |
| 20-20-115-036-0000 20-20-117-002-0000 20-20-20-040-0000 20-20-116-031-0000 20-19-207-002-0000 20-11-130-024-0000 20-20-402-007-0000 20-20-110-044-0000 20-07-412-008-0000 20-17-310-02-0000 20-17-301-002-0000 20-07-423-035-0000 20-07-423-035-0000 20-20-303-020-0000 | 6419 S JUSTINE ST 6530 S LOOMIS BLVD 6603 S JUSTINE ST 6323 S ABERDEEN ST 6640 S JUSTINE ST 1607 W 63RD ST 5830 S EILZABETH ST 6719 S ABERDEEN ST 6452 S BISHOP ST 5219 S WOOD ST 5624 S PEORIA ST 1523 W 59TH ST 5314 S ASALLAND AVE 6347 S CARPENTER ST | Owned by City | RS-3 RT-4 RS-3 RS-3 C1-2 M1-1 RS-3 RS-3 RS-3 RS-3 RS-3 | 16 WEST ENGLEWOOD 16 WEST ENGLEWOOD 16 WEST ENGLEWOOD 16 ENGLEWOOD 16 WEST ENGLEWOOD 16 WEST ENGLEWOOD 16 WEST ENGLEWOOD 16 ENGLEWOOD 16 WEST ENGLEWOOD 16 WEST ENGLEWOOD 16 WEST ENGLEWOOD 16 WEST ENGLEWOOD 16 NEW CITY 16 ENGLEWOOD 16 WEST ENGLEWOOD 16 WEST ENGLEWOOD 16 WEST ENGLEWOOD 16 MEST ENGLEWOOD 16 NEW CITY 16 ENGLEWOOD | Unverified Unverified Unverified Unverified Unverified Verified Verified Verified Unverified Unverified Unverified Unverified Unverified Unverified Partially Verified Partially Verified Partially Verified Partially Verified | |
| 20-20-115-036-0000 20-20-117-002-0000 20-20-20-040-0000 20-20-116-031-0000 20-19-207-002-0000 20-17-130-024-0000 20-20-402-007-0000 20-20-110-044-0000 20-07-412-008-0000 20-17-213-024-0000 20-17-301-002-00000 20-07-423-035-0000 | 6419 S JUSTINE ST 6530 S LOOMIS BLVD 6603 S JUSTINE ST 6323 S ABERDEEN ST 6640 S JUSTINE ST 1607 W 63RD ST 5830 S ELIZABETH ST 6719 S ABERDEEN ST 6452 S BISHOP ST 5219 S WOOD ST 5624 S PEORIA ST 1523 W 59TH ST 5314 S ASHLAND AVE | Owned by City | RS-3 RT-4 RS-3 RS-3 C1-2 M1-1 RS-3 RS-3 RS-3 RS-3 RS-3 | 16 WEST ENGLEWOOD 16 WEST ENGLEWOOD 16 WEST ENGLEWOOD 16 ENGLEWOOD 16 WEST ENGLEWOOD 16 WEST ENGLEWOOD 16 WEST ENGLEWOOD 16 ENGLEWOOD 16 ENGLEWOOD 16 WEST ENGLEWOOD 16 NEW CITY 16 ENGLEWOOD 16 WEST ENGLEWOOD 16 NEW CITY | Unverified Unverified Unverified Unverified Unverified Verified Verified Unverified Partially Verified Unverified | |
| 20-20-115-036-0000 20-20-117-002-0000 20-20-20-040-0000 20-20-116-031-0000 20-19-207-002-0000 20-11-130-024-0000 20-20-402-007-0000 20-20-110-044-0000 20-07-412-008-0000 20-17-310-02-0000 20-17-301-002-0000 20-07-423-035-0000 20-07-423-035-0000 20-20-303-020-0000 | 6419 S JUSTINE ST 6530 S LOOMIS BLVD 6603 S JUSTINE ST 6323 S ABERDEEN ST 6640 S JUSTINE ST 1607 W 63RD ST 5830 S EILZABETH ST 6719 S ABERDEEN ST 6452 S BISHOP ST 5219 S WOOD ST 5624 S PEORIA ST 1523 W 59TH ST 5314 S ASALLAND AVE 6347 S CARPENTER ST | Owned by City | RS-3 RT-4 RS-3 RS-3 C1-2 M1-1 RS-3 RS-3 RS-3 RS-3 RS-3 | 16 WEST ENGLEWOOD 16 WEST ENGLEWOOD 16 WEST ENGLEWOOD 16 ENGLEWOOD 16 WEST ENGLEWOOD 16 WEST ENGLEWOOD 16 WEST ENGLEWOOD 16 ENGLEWOOD 16 WEST ENGLEWOOD 16 WEST ENGLEWOOD 16 WEST ENGLEWOOD 16 WEST ENGLEWOOD 16 NEW CITY 16 ENGLEWOOD 16 WEST ENGLEWOOD 16 WEST ENGLEWOOD 16 WEST ENGLEWOOD 16 MEST ENGLEWOOD 16 NEW CITY 16 ENGLEWOOD | Unverified Unverified Unverified Unverified Unverified Verified Verified Verified Unverified Unverified Unverified Unverified Unverified Unverified Partially Verified Partially Verified Partially Verified Partially Verified | |
| 20-20-115-036-0000 20-20-117-002-0000 20-20-20-20-0000 20-116-031-0000 20-19-207-002-0000 20-17-130-024-0000 20-20-402-007-0000 20-20-110-044-0000 20-07-412-008-0000 20-17-213-024-0000 20-17-301-002-0000 20-07-423-035-0000 20-20-20-30-20-0000 20-17-329-037-0000 | 6419 S JUSTINE ST 6530 S LOOMIS BLVD 6603 S JUSTINE ST 6323 S ABERDEEN ST 6640 S JUSTINE ST 1607 W 63RD ST 5830 S ELIZABETH ST 6719 S ABERDEEN ST 6452 S BISHOP ST 5219 S WOOD ST 5624 S PEORIA ST 1523 W 59TH ST 5314 S ASHLAND AVE 6347 S CARPENTER ST 1324 W 63RD ST | Owned by City | RS-3 RT-4 RS-3 RS-3 RS-3 C1-2 M1-1 RS-3 RS-3 RS-3 RS-3 RS-3 C1-2 | 16 WEST ENGLEWOOD 16 WEST ENGLEWOOD 16 WEST ENGLEWOOD 16 ENGLEWOOD 16 WEST ENGLEWOOD 16 WEST ENGLEWOOD 16 WEST ENGLEWOOD 16 WEST ENGLEWOOD 16 ENGLEWOOD 16 NEW CITY 16 ENGLEWOOD 16 NEST ENGLEWOOD | Unverified Unverified Unverified Unverified Unverified Verified Verified Verified Unverified Unverified Unverified Unverified Unverified Unverified Unverified Unverified Partially Verified Partially Verified Unverified Unverified Unverified Unverified | 6/4/1967 |
| 20-20-115-036-0000 20-20-117-002-0000 20-20-20-040-0000 20-20-116-031-0000 20-19-207-002-0000 20-11-030-004-0000 20-20-402-007-0000 20-20-110-044-0000 20-07-412-008-0000 20-17-301-002-0000 20-17-301-002-0000 20-17-302-0000 20-17-332-0000 20-17-332-0000 20-17-332-0000 20-20-201-0000 20-17-332-0000 | 6419 S JUSTINE ST 6530 S LOOMIS BLVD 6603 S JUSTINE ST 6323 S ABERDEEN ST 6640 S JUSTINE ST 1607 W 63RD ST 5830 S ELIZABETH ST 6719 S ABERDEEN ST 6452 S BISHOP ST 5219 S WOOD ST 5624 S PEORIA ST 1523 W 59TH ST 5314 S ASHLAND AVE 6347 S CARPENTER ST 1324 W 63RD ST 1101 W 63RD ST 6428 S MORGAN ST | Owned by City | RS-3 RT-4 RS-3 RS-3 RS-3 C1-2 M1-1 RS-3 RS-3 RS-3 RS-3 C1-2 RS-3 C1-2 RS-3 C1-2 RS-3 | 16 WEST ENGLEWOOD 16 WEST ENGLEWOOD 16 WEST ENGLEWOOD 16 ENGLEWOOD 16 WEST ENGLEWOOD 16 WEST ENGLEWOOD 16 ENGLEWOOD 16 ENGLEWOOD 16 WEST ENGLEWOOD 16 TO WEST ENGLEWOOD 16 WEST ENGLEWOOD 16 WEST ENGLEWOOD 16 WEST ENGLEWOOD 16 ENGLEWOOD 16 ENGLEWOOD 16 ENGLEWOOD 16 ENGLEWOOD | Unverified Unverified Unverified Unverified Unverified Verified Verified Verified Unverified Unverified Unverified Unverified Unverified Unverified Partially Verified Partially Verified Partially Verified Unverified | 6/4/1967 |
| 20-20-115-036-0000 20-20-117-002-0000 20-20-20-20-0000 20-116-031-0000 20-119-207-002-0000 20-11-130-024-0000 20-20-110-044-0000 20-07-412-008-0000 20-17-213-024-0000 20-17-213-024-0000 20-17-23-024-0000 20-17-301-002-0000 20-17-301-002-0000 20-17-301-009-0000 20-20-201-009-0000 20-20-201-009-0000 20-20-201-009-0000 20-20-11-033-0000 20-17-217-026-0000 | 6419 S JUSTINE ST 6530 S LOOMIS BLVD 6603 S JUSTINE ST 6323 S ABERDEEN ST 6640 S JUSTINE ST 1607 W 63RD ST 5830 S ELIZABETH ST 6719 S ABERDEEN ST 6452 S BISHOP ST 5219 S WOOD ST 5624 S PEORIA ST 1523 W 59TH ST 5314 S ASHLAND AVE 6347 S CARPENTER ST 1324 W 63RD ST 1101 W 63RD ST 6428 S MORGAN ST 5759 S MAY ST | Owned by City | RS-3 RT-4 RS-3 RS-3 C1-2 M1-1 RS-3 RS-3 RS-3 RS-3 C1-2 RS-3 RS-3 RS-3 RS-3 RS-3 | 16 WEST ENGLEWOOD 16 WEST ENGLEWOOD 16 WEST ENGLEWOOD 16 ENGLEWOOD 16 WEST ENGLEWOOD 16 WEST ENGLEWOOD 16 WEST ENGLEWOOD 16 WEST ENGLEWOOD 16 MEST ENGLEWOOD 16 NEW CITY 16 ENGLEWOOD 16 NEW CITY 16 ENGLEWOOD 16 NEW CITY 16 ENGLEWOOD 16 TENGLEWOOD 16 ENGLEWOOD | Unverified Unverified Unverified Unverified Unverified Verified Verified Verified Verified Unverified Unverified Unverified Unverified Unverified Unverified Partially Verified Partially Verified Unverified Partially Verified Unverified Partially Verified Unverified Unverified Unverified Unverified Unverified | 6/4/1967 |
| 20-20-115-036-0000 20-20-117-002-0000 20-20-200-00000 20-20-116-031-0000 20-19-207-002-0000 20-17-130-024-0000 20-20-402-007-0000 20-20-110-044-0000 20-17-213-024-0000 20-17-213-024-0000 20-17-213-024-0000 20-17-301-002-0000 20-17-301-002-0000 20-17-329-037-0000 20-20-203-020-0000 20-20-201-039-0000 20-20-211-033-0000 20-17-217-026-0000 20-17-217-026-0000 | 6419 S JUSTINE ST 6530 S LOOMIS BLVD 6603 S JUSTINE ST 6323 S ABERDEEN ST 6640 S JUSTINE ST 1607 W 63RD ST 5830 S ELIZABETH ST 6719 S ABERDEEN ST 6452 S BISHOP ST 5219 S WOOD ST 5624 S PEORIA ST 1523 W 59TH ST 5314 S ASHLAND AVE 6347 S CARPENTER ST 1324 W 63RD ST 1101 W 63RD ST 1428 S MORGAN ST 5759 S MAY ST 5937 S ABERDEEN ST | Owned by City | RS-3 RT-4 RS-3 RS-3 RS-3 C1-2 M1-1 RS-3 RS-3 RS-3 RS-3 C1-2 RS-3 C1-2 RS-3 C1-2 RS-3 RS-3 | 16 WEST ENGLEWOOD 16 WEST ENGLEWOOD 16 WEST ENGLEWOOD 16 ENGLEWOOD 16 WEST ENGLEWOOD 16 WEST ENGLEWOOD 16 WEST ENGLEWOOD 16 ENGLEWOOD 16 ENGLEWOOD 16 ENGLEWOOD 16 NEW CITY 16 ENGLEWOOD 16 TO SENGLEWOOD 16 ENGLEWOOD 16 ENGLEWOOD 16 ENGLEWOOD 16 ENGLEWOOD 16 ENGLEWOOD 16 ENGLEWOOD | Unverified Unverified Unverified Unverified Unverified Verified Verified Verified Unverified Unverified Unverified Unverified Unverified Partially Verified Partially Verified Partially Verified Unverified | 6/4/1967 |
| 20-20-115-036-0000 20-20-117-002-0000 20-20-20-040-0000 20-20-116-031-0000 20-19-207-002-0000 20-19-207-002-0000 20-20-402-007-0000 20-20-402-007-0000 20-17-130-040-0000 20-17-213-024-0000 20-17-213-024-0000 20-17-301-002-0000 20-17-301-002-0000 20-17-301-002-0000 20-17-301-0000 20-20-201-0000 20-17-301-0000 20-20-201-0000 20-17-217-026-0000 20-17-217-026-0000 20-17-217-026-0000 20-17-217-020-0000 20-17-217-020-0000 | 6419 S JUSTINE ST 6530 S LOOMIS BLVD 6603 S JUSTINE ST 6323 S ABERDEEN ST 6640 S JUSTINE ST 1607 W 63RD ST 5830 S ELIZABETH ST 6719 S ABERDEEN ST 6452 S BISHOP ST 5219 S WOOD ST 5624 S PEORIA ST 1523 W 59TH ST 1524 W 63RD ST 1314 W 63RD ST 1310 W 63RD ST 6428 S MORGAN ST 5759 S MAY ST 5937 S ABERDEEN ST 5735 S SANGAMON ST | Owned by City | RS-3 RT-4 RS-3 RS-3 RS-3 RS-3 RS-3 RS-3 RS-3 RS-3 | 16 WEST ENGLEWOOD 16 WEST ENGLEWOOD 16 ENGLEWOOD 16 ENGLEWOOD 16 WEST ENGLEWOOD 16 WEST ENGLEWOOD 16 WEST ENGLEWOOD 16 WEST ENGLEWOOD 16 ENGLEWOOD 16 NEST ENGLEWOOD 16 WEST ENGLEWOOD 16 ENGLEWOOD | Unverified Unverified Unverified Unverified Unverified Verified Verified Verified Unverified Unverified Unverified Unverified Unverified Unverified Unverified Partially Verified Partially Verified Unverified | 6/4/1967 |
| 20-20-115-036-0000 20-20-117-002-0000 20-20-20-040-0000 20-20-116-031-0000 20-19-207-002-0000 20-17-130-024-0000 20-20-110-044-0000 20-07-10-044-0000 20-07-10-044-0000 20-07-10-044-0000 20-07-31-024-0000 20-17-31-002-0000 20-07-323-035-0000 20-20-201-009-0000 20-17-321-035-0000 20-20-211-033-0000 20-17-217-026-0000 20-17-217-026-0000 20-17-217-026-0000 20-17-221-012-0000 20-17-211-030-0000 20-17-119-030-0000 | 6419 S JUSTINE ST 6530 S LOOMIS BLVD 6603 S JUSTINE ST 6323 S ABERDEEN ST 6640 S JUSTINE ST 1607 W 63RD ST 5830 S ELIZABETH ST 6719 S ABERDEEN ST 6452 S BISHOP ST 5219 S WOOD ST 5624 S PEORIA ST 1523 W 59TH ST 5314 S ASHLAND AVE 6347 S CARPENTER ST 1324 W 63RD ST 1101 W 63RD ST 1401 W 63RD ST 1408 S MORGAN ST 5759 S MAY ST 5937 S ABERDEEN ST 5735 S SANGAMON ST 5735 S SANGAMON ST 5712 S LOOMIS BLVD | Owned by City | RS-3 RT-4 RS-3 RS-3 RS-3 C1-2 M1-1 RS-3 RS-3 RS-3 RS-3 RS-3 RS-3 RS-3 RS-3 | 16 WEST ENGLEWOOD 16 WEST ENGLEWOOD 16 WEST ENGLEWOOD 16 ENGLEWOOD 16 WEST ENGLEWOOD 16 NEW CITY 16 ENGLEWOOD 16 NEW CITY 16 ENGLEWOOD 16 WEST ENGLEWOOD 16 TO SET ENGLEWOOD 16 ENGLEWOOD | Unverified Unverified Unverified Unverified Unverified Verified Verified Verified Verified Unverified Unverified Unverified Unverified Unverified Unverified Unverified Partially Verified Unverified | 6/4/1967 |
| 20-20-115-036-0000 20-20-117-002-0000 20-20-20-040-0000 20-20-116-031-0000 20-19-207-002-0000 20-19-207-002-0000 20-19-207-0000 20-20-402-007-0000 20-20-402-007-0000 20-17-213-024-0000 20-17-301-002-0000 20-17-301-002-0000 20-17-329-037-0000 20-20-203-020-0000 20-17-329-037-0000 20-20-211-033-0000 20-17-217-026-0000 20-17-217-026-0000 20-17-217-026-0000 20-17-191-030-0000 20-17-119-030-0000 20-17-119-030-0000 | 6419 S JUSTINE ST 6530 S LOOMIS BLVD 6603 S JUSTINE ST 6323 S ABERDEEN ST 6640 S JUSTINE ST 1607 W 63RD ST 5830 S ELIZABETH ST 6719 S ABERDEEN ST 6425 S BISHOP ST 5219 S WOOD ST 5249 S WOOD ST 5249 S FOORIA ST 1523 W 597H ST 5314 S ASHLAND AVE 6347 S CARPENTER ST 1324 W 63RD ST 1101 W 63RD ST 6428 S MORGAN ST 5795 S AMY ST 5937 S ABERDEEN ST 5735 S SANGAMON ST 5732 S LOOMIS BLVD 6618 S BISHOP ST | Owned by City | RS-3 RT-4 RS-3 RS-3 RS-3 RS-3 RS-3 RS-3 RS-3 RS-3 | 16 WEST ENGLEWOOD 16 WEST ENGLEWOOD 16 WEST ENGLEWOOD 16 ENGLEWOOD 16 WEST ENGLEWOOD 16 WEST ENGLEWOOD 16 ENGLEWOOD 16 ENGLEWOOD 16 ENGLEWOOD 16 ENGLEWOOD 16 NEW CITY 16 ENGLEWOOD 16 WEST ENGLEWOOD 16 WEST ENGLEWOOD | Unverified Unverified Unverified Unverified Unverified Verified Verified Verified Unverified Unverified Unverified Unverified Unverified Partially Verified Partially Verified Partially Verified Unverified | 6/4/1967 |
| 20-20-115-036-0000 20-20-117-002-0000 20-20-20-040-0000 20-20-116-031-0000 20-19-207-002-0000 20-19-207-002-0000 20-19-10-040-0000 20-20-402-007-0000 20-20-110-044-0000 20-17-213-024-0000 20-17-213-024-0000 20-17-301-002-0000 20-17-303-0000 20-20-203-020-0000 20-17-329-037-0000 20-20-201-033-0000 20-17-217-026-0000 20-17-119-030-0000 20-17-119-030-0000 20-17-119-030-0000 20-20-11-119-030-0000 20-20-11-119-030-0000 20-20-11-103-0000 20-17-119-030-0000 20-20-11-103-00000 20-20-11-103-00000 20-20-11-103-00000 | 6419 S JUSTINE ST 6530 S LOOMIS BLVD 6603 S JUSTINE ST 6323 S ABERDEEN ST 6640 S JUSTINE ST 1607 W 63RD ST 5830 S ELIZABETH ST 6719 S ABERDEEN ST 6452 S BISHOP ST 5219 S WOOD ST 5624 S PEORIA ST 1523 W 59TH ST 1523 W 59TH ST 1314 S ASHLAND AVE 6347 S CARPENTER ST 1324 W 63RD ST 1101 W 63RD ST 1401 W 63RD ST 5793 S AMERDEEN ST 5793 S ABERDEEN ST 5735 S SANGAMON ST 5712 S LOOMIS BLVD 6618 S BISHOP ST 2124 W 68TH PL | Owned by City | RS-3 RT-4 RS-3 RS-3 RS-3 RS-3 RS-3 RS-3 RS-3 RS-3 | 16 WEST ENGLEWOOD 16 WEST ENGLEWOOD 16 ENGLEWOOD 16 ENGLEWOOD 16 WEST ENGLEWOOD 16 NEW CITY 16 ENGLEWOOD 16 WEST ENGLEWOOD 16 WEST ENGLEWOOD 16 WEST ENGLEWOOD 16 WEST ENGLEWOOD | Unverified Unverified Unverified Unverified Unverified Verified Verified Verified Unverified Unverified Unverified Unverified Unverified Unverified Unverified Partially Verified Partially Verified Unverified | 6/4/1967 |
| 20-20-115-036-0000 20-20-117-002-0000 20-20-20-040-0000 20-20-116-031-0000 20-19-207-002-0000 20-19-207-002-0000 20-19-207-0000 20-20-402-007-0000 20-20-402-007-0000 20-17-213-024-0000 20-17-301-002-0000 20-17-301-002-0000 20-17-329-037-0000 20-20-203-020-0000 20-17-329-037-0000 20-20-211-033-0000 20-17-217-026-0000 20-17-217-026-0000 20-17-217-026-0000 20-17-191-030-0000 20-17-119-030-0000 20-17-119-030-0000 | 6419 S JUSTINE ST 6530 S LOOMIS BLVD 6603 S JUSTINE ST 6323 S ABERDEEN ST 6640 S JUSTINE ST 1607 W 63RD ST 5830 S ELIZABETH ST 6719 S ABERDEEN ST 6425 S BISHOP ST 5219 S WOOD ST 5249 S WOOD ST 5249 S FOORIA ST 1523 W 597H ST 5314 S ASHLAND AVE 6347 S CARPENTER ST 1324 W 63RD ST 1101 W 63RD ST 6428 S MORGAN ST 5795 S AMY ST 5937 S ABERDEEN ST 5735 S SANGAMON ST 5732 S LOOMIS BLVD 6618 S BISHOP ST | Owned by City | RS-3 RT-4 RS-3 RS-3 RS-3 RS-3 RS-3 RS-3 RS-3 RS-3 | 16 WEST ENGLEWOOD 16 WEST ENGLEWOOD 16 WEST ENGLEWOOD 16 ENGLEWOOD 16 WEST ENGLEWOOD 16 WEST ENGLEWOOD 16 ENGLEWOOD 16 ENGLEWOOD 16 ENGLEWOOD 16 ENGLEWOOD 16 NEW CITY 16 ENGLEWOOD 16 WEST ENGLEWOOD 16 WEST ENGLEWOOD | Unverified Unverified Unverified Unverified Unverified Verified Verified Verified Unverified Unverified Unverified Unverified Unverified Partially Verified Partially Verified Partially Verified Unverified | 6/4/1967 |
| 20-20-115-036-0000 20-20-117-002-0000 20-20-20-040-0000 20-20-116-031-0000 20-19-207-002-0000 20-19-207-002-0000 20-19-10-040-0000 20-20-402-007-0000 20-20-110-044-0000 20-17-213-024-0000 20-17-213-024-0000 20-17-301-002-0000 20-17-303-0000 20-20-203-020-0000 20-17-329-037-0000 20-20-201-033-0000 20-17-217-026-0000 20-17-119-030-0000 20-17-119-030-0000 20-17-119-030-0000 20-20-11-119-030-0000 20-20-11-119-030-0000 20-20-11-103-0000 20-17-119-030-0000 20-20-11-103-00000 20-20-11-103-00000 20-20-11-103-00000 | 6419 S JUSTINE ST 6530 S LOOMIS BLVD 6603 S JUSTINE ST 6323 S ABERDEEN ST 6640 S JUSTINE ST 1607 W 63RD ST 5830 S ELIZABETH ST 6719 S ABERDEEN ST 6452 S BISHOP ST 5219 S WOOD ST 5624 S PEORIA ST 1523 W 59TH ST 1523 W 59TH ST 1314 S ASHLAND AVE 6347 S CARPENTER ST 1324 W 63RD ST 1101 W 63RD ST 1401 W 63RD ST 5793 S AMERDEEN ST 5793 S ABERDEEN ST 5735 S SANGAMON ST 5712 S LOOMIS BLVD 6618 S BISHOP ST 2124 W 68TH PL | Owned by City | RS-3 RT-4 RS-3 RS-3 RS-3 RS-3 RS-3 RS-3 RS-3 RS-3 | 16 WEST ENGLEWOOD 16 WEST ENGLEWOOD 16 ENGLEWOOD 16 ENGLEWOOD 16 WEST ENGLEWOOD 16 NEW CITY 16 ENGLEWOOD 16 WEST ENGLEWOOD 16 WEST ENGLEWOOD 16 WEST ENGLEWOOD 16 WEST ENGLEWOOD | Unverified Unverified Unverified Unverified Unverified Verified Verified Verified Unverified Unverified Unverified Unverified Unverified Unverified Unverified Partially Verified Partially Verified Unverified | 6/4/1967 |
| 20-20-115-036-0000 20-20-117-002-0000 20-20-20-040-0000 20-20-116-031-0000 20-19-207-002-0000 20-17-130-024-0000 20-20-110-044-0000 20-20-110-044-0000 20-17-213-024-0000 20-17-213-024-0000 20-17-23-024-0000 20-17-23-020-0000 20-20-203-020-0000 20-17-213-020-0000 20-17-213-020-0000 20-17-131-020-0000 20-17-131-010-0000 20-17-131-010-0000 20-17-131-010-0000 20-17-119-030-0000 20-17-119-030-0000 20-17-119-030-0000 20-17-119-030-0000 20-17-119-030-0000 20-17-119-030-0000 20-17-119-030-0000 20-17-119-030-0000 | 6419 S JUSTINE ST 6530 S LOOMIS BLVD 6603 S JUSTINE ST 6323 S ABERDEEN ST 6640 S JUSTINE ST 1607 W 63RD ST 5830 S ELIZABETH ST 6719 S ABERDEEN ST 6452 S BISHOP ST 5219 S WOOD ST 5624 S PEORIA ST 1523 W 59TH ST 5314 S ASHLAND AVE 6347 S CARPENTER ST 1324 W 63RD ST 1101 W 63RD ST 1011 W 63RD ST 6428 S MORGAN ST 5759 S MAY ST 5937 S ABERDEEN ST 5735 S SANGAMON ST 5712 S LOOMIS BLVD 6618 S BISHOP ST 2124 W 68TH PL 6129 S ADA ST | Owned by City | RS-3 RT-4 RS-3 RS-3 RS-3 RS-3 RS-3 RS-3 RS-3 RS-3 | 16 WEST ENGLEWOOD 16 WEST ENGLEWOOD 16 WEST ENGLEWOOD 16 ENGLEWOOD 16 WEST ENGLEWOOD 16 WEST ENGLEWOOD 16 WEST ENGLEWOOD 16 WEST ENGLEWOOD 16 MEST ENGLEWOOD 16 NEW CITY 16 ENGLEWOOD 16 NEW CITY 16 ENGLEWOOD 16 NEW CITY 16 ENGLEWOOD 16 WEST ENGLEWOOD | Unverified Unverified Unverified Unverified Unverified Verified Verified Verified Verified Unverified | 6/4/1967 |
| 20-20-115-036-0000 20-20-117-002-0000 20-20-20-040-0000 20-20-116-031-0000 20-19-207-002-0000 20-19-207-002-0000 20-19-207-002-0000 20-20-402-007-0000 20-20-402-007-0000 20-17-301-002-0000 20-17-301-002-0000 20-17-301-002-0000 20-17-329-037-0000 20-20-203-0000 20-17-329-037-0000 20-20-201-009-0000 20-17-217-026-0000 20-17-217-026-0000 20-17-217-026-0000 20-17-329-037-0000 20-17-329-037-0000 20-17-321-018-0000 20-17-321-018-0000 20-17-321-018-0000 20-17-321-018-0000 20-17-321-018-0000 | 6419 S JUSTINE ST 6530 S LOOMIS BLVD 6603 S JUSTINE ST 6323 S ABERDEEN ST 6640 S JUSTINE ST 1607 W 63RD ST 5830 S ELIZABETH ST 6719 S ABERDEEN ST 6425 S BISHOP ST 5219 S WOOD ST 5249 S WOOD ST 5249 S PEORIA ST 1523 W 597H ST 5314 S ASHLAND AVE 6347 S CARPENTER ST 1324 W 63RD ST 1101 W 63RD ST 6428 S MORGAN ST 5795 S MAY ST 5937 S ABERDEEN ST 5735 S SANGAMON ST 5732 S SANGAMON ST 5732 S LOOMIS BLVD 6618 S BISHOP ST 2124 W 687H PL 6129 S ADA ST 6233 S ABERDEEN ST | Owned by City | RS-3 RT-4 RS-3 RS-3 RS-3 RS-3 RS-3 RS-3 RS-3 RS-3 | 16 WEST ENGLEWOOD 16 WEST ENGLEWOOD 16 WEST ENGLEWOOD 16 ENGLEWOOD 16 ENGLEWOOD 16 WEST ENGLEWOOD 16 WEST ENGLEWOOD 16 ENGLEWOOD 16 ENGLEWOOD 16 ENGLEWOOD 16 ENGLEWOOD 16 NEW CITY 16 ENGLEWOOD 16 NEW CITY 16 ENGLEWOOD 16 NEW CITY 16 ENGLEWOOD 16 WEST ENGLEWOOD | Unverified Unverified Unverified Unverified Unverified Verified Verified Verified Unverified Unverified Unverified Unverified Unverified Partially Verified Partially Verified Partially Verified Unverified | 6/4/1967 |
| 20-20-115-036-0000 20-20-117-002-0000 20-20-107-002-0000 20-20-116-031-0000 20-19-207-002-0000 20-17-130-024-0000 20-20-402-007-0000 20-20-402-007-0000 20-17-213-024-0000 20-17-213-024-0000 20-17-213-024-0000 20-17-233-0000 20-20-203-020-0000 20-17-302-0000 20-17-302-0000 20-17-302-0000 20-17-303-0000 20-17-317-026-0000 20-17-318-010-0000 20-17-318-010-0000 20-17-318-011-0000 20-17-318-011-0000 20-17-318-011-0000 20-17-318-011-0000 20-17-318-011-0000 20-17-318-011-0000 20-17-318-011-0000 20-17-318-011-0000 20-17-318-011-0000 20-17-318-011-0000 20-17-318-011-0000 20-17-318-011-0000 20-17-318-011-0000 20-17-318-011-0000 | 6419 S JUSTINE ST 6530 S LOOMIS BLVD 6603 S JUSTINE ST 6323 S ABERDEEN ST 6640 S JUSTINE ST 1607 W 63RD ST 5830 S ELIZABETH ST 6719 S ABERDEEN ST 6412 S BHOP ST 5219 S WOOD ST 5624 S PEORIA ST 1523 W 59TH ST 5314 S ASHLAND AVE 6347 S CARPENTER ST 1324 W 63RD ST 1101 W 63RD ST 1401 W 63RD ST 1593 S ABERDEEN ST 5759 S MAY ST 5937 S ABERDEEN ST 5735 S SANGAMON ST 5712 S LOOMIS BLVD 6618 S BISHOP ST 2124 W 68TH PL 6129 S ADA ST 6233 S ABERDEEN ST 6235 CARPENTER ST | Owned by City | RS-3 RT-4 RS-3 RS-3 RS-3 RS-3 RS-3 RS-3 RS-3 RS-3 | 16 WEST ENGLEWOOD 16 WEST ENGLEWOOD 16 WEST ENGLEWOOD 16 ENGLEWOOD 16 WEST ENGLEWOOD 16 WEST ENGLEWOOD 16 WEST ENGLEWOOD 16 WEST ENGLEWOOD 16 MEST ENGLEWOOD 16 NEW CITY 16 ENGLEWOOD 16 NEW CITY 16 ENGLEWOOD 16 NEW CITY 16 ENGLEWOOD 16 WEST ENGLEWOOD 16 ENGLEWOOD | Unverified Unverified Unverified Unverified Unverified Verified Verified Verified Verified Unverified | 6/4/1967 |
| 20-20-115-036-0000 20-20-117-002-0000 20-20-10000 20-20-116-031-0000 20-19-207-002-0000 20-19-207-002-0000 20-19-207-002-0000 20-110-044-0000 20-20-110-044-0000 20-17-301-002-0000 20-17-301-002-0000 20-17-301-002-0000 20-17-301-002-0000 20-17-329-037-0000 20-20-203-0000 20-17-329-037-0000 20-17-329-037-0000 20-17-117-217-026-0000 20-17-217-026-0000 20-17-217-018-0000 20-17-321-018-0000 20-17-321-018-0000 20-17-418-016-0000 20-17-418-016-0000 20-17-418-016-0000 20-17-418-016-0000 20-17-418-016-0000 20-17-418-016-0000 20-17-418-016-0000 20-17-112-027-0000 | 6419 S JUSTINE ST 6530 S LOOMIS BLVD 6603 S JUSTINE ST 6323 S ABERDEEN ST 6640 S JUSTINE ST 1607 W 63RD ST 5830 S ELIZABETH ST 6719 S ABERDEEN ST 6425 S BISHOP ST 5219 S WOOD ST 5249 S WOOD ST 5249 S FOOR ST 523 W 597H ST 5314 S ASHLAND AVE 6347 S CARPENTER ST 1324 W 63RD ST 1101 W 63RD ST 6428 S MORGAN ST 5795 S MAY ST 5937 S ABERDEEN ST 5735 S SANGAMON ST 5732 S SANGAMON ST 5732 S BISHOP ST 2124 W 687H PL 6129 S ADA ST 6233 S ABERDEEN ST 6233 S ABERDEEN ST 6233 S ABERDEEN ST 5623 S ABERDEEN ST 5624 S ABERDEEN ST 5625 S ABERDEEN ST 5626 S ABERDEEN ST 5640 S CARPENTER ST 6640 S HOVNE AVE | Owned by City | RS-3 RT-4 RS-3 RS-3 RS-3 RS-3 RS-3 RS-3 RS-3 RS-3 | 16 WEST ENGLEWOOD 16 WEST ENGLEWOOD 16 WEST ENGLEWOOD 16 ENGLEWOOD 16 ENGLEWOOD 16 WEST ENGLEWOOD 16 WEST ENGLEWOOD 16 ENGLEWOOD 16 ENGLEWOOD 16 ENGLEWOOD 16 ENGLEWOOD 16 ENGLEWOOD 16 NEW CITY 16 ENGLEWOOD 16 NEW CITY 16 ENGLEWOOD 16 NEW CITY 16 ENGLEWOOD 16 WEST ENGLEWOOD 16 WEST ENGLEWOOD 16 WEST ENGLEWOOD 16 WEST ENGLEWOOD 16 WEST ENGLEWOOD | Unverified Unverified Unverified Unverified Unverified Verified Verified Verified Unverified Unverified Unverified Unverified Unverified Unverified Partially Verified Partially Verified Partially Verified Unverified | 6/4/1967 |
| 20-20-115-036-0000 20-20-117-002-0000 20-20-107-002-0000 20-20-116-031-0000 20-19-207-002-0000 20-19-207-002-0000 20-19-10-004-0000 20-20-402-007-0000 20-20-110-044-0000 20-17-213-024-0000 20-17-213-024-0000 20-17-301-002-0000 20-17-303-0000 20-20-203-020-0000 20-17-329-037-0000 20-20-201-09000 20-17-217-026-0000 20-17-191-030-0000 20-17-191-030-0000 20-17-321-018-0000 20-17-321-018-0000 20-17-321-018-0000 20-17-321-018-0000 20-17-321-018-0000 20-17-321-018-0000 20-17-321-018-0000 20-17-321-018-0000 20-17-321-018-0000 20-17-321-018-0000 20-17-321-018-0000 20-17-321-018-0000 20-17-321-018-0000 20-17-321-018-0000 20-17-112-07-0000 20-17-112-07-0000 20-19-108-026-0000 | 6419 S JUSTINE ST 6530 S LOOMIS BLVD 6603 S JUSTINE ST 6323 S ABERDEEN ST 6640 S JUSTINE ST 1607 W 63RD ST 5830 S ELIZABETH ST 6719 S ABERDEEN ST 6452 S BISHOP ST 5219 S WOOD ST 5219 S WOOD ST 5243 P 69718 ST 1523 W 5971 ST 1314 S ASHLAND AVE 6347 S CARPENTER ST 1324 W 63RD ST 1101 W 63RD ST 1401 W 63RD ST 15937 S ABERDEEN ST 5759 S MAY ST 5737 S ABERDEEN ST 5731 S S BISHOP ST 2124 W 6871 PL 6129 S ADA ST 6233 S ABERDEEN ST 5732 S ABERDEEN ST 5732 S ABERDEEN ST 5733 S ABERDEEN ST 5734 S ABERDEEN ST 5735 S ABERDEEN ST 5736 S ABERDEEN ST 5736 S ABERDEEN ST 5736 S ABERDEEN ST 5737 S ABERDEEN ST 5738 S ABERDEEN ST 5738 S ABERDEEN ST 6233 S ABERDEEN ST 57410 S ABERDEEN ST 5759 S ABERDEEN ST | Owned by City | RS-3 RT-4 RS-3 RS-3 RS-3 RS-3 RS-3 RS-3 RS-3 RS-3 | 16 WEST ENGLEWOOD 16 WEST ENGLEWOOD 16 ENGLEWOOD 16 ENGLEWOOD 16 WEST ENGLEWOOD 16 NEW CITY 16 ENGLEWOOD 16 NEW CITY 16 ENGLEWOOD 16 WEST ENGLEWOOD 16 WEST ENGLEWOOD 16 WEST ENGLEWOOD 16 WEST ENGLEWOOD 16 CHICLAGO LAWN | Unverified Unverified Unverified Unverified Unverified Verified Verified Verified Verified Unverified Unverified Unverified Unverified Unverified Unverified Partially Verified Partially Verified Unverified | 6/4/1967 |
| 20-20-115-036-0000 20-20-117-002-0000 20-20-20-040-0000 20-20-116-031-0000 20-19-207-002-0000 20-17-130-024-0000 20-20-402-007-0000 20-20-402-007-0000 20-17-213-024-0000 20-17-213-024-0000 20-17-213-024-0000 20-17-233-0000 20-20-203-020-0000 20-17-309-0000 20-17-309-0000 20-17-309-0000 20-17-309-0000 20-17-319-0000 20-17-319-0000 20-17-319-0000 20-17-319-0000 20-17-319-0000 20-17-319-0000 20-17-319-0000 20-17-319-0000 20-17-319-0000 20-17-319-0000 20-17-319-0000 20-17-319-0000 20-17-319-0000 20-17-319-0000 20-17-319-0000 20-17-319-0000 20-17-319-0000 20-17-319-0000 20-17-319-0000 20-17-319-0000 20-17-319-0000 20-17-319-0000 20-17-319-0000 20-17-319-0000 20-17-319-0000 20-17-319-0000 20-17-319-0000 20-17-319-0000 20-17-319-0000 20-17-108-026-0000 20-20-20-9017-0000 | 6419 S JUSTINE ST 6530 S LOOMIS BLVD 6603 S JUSTINE ST 6323 S ABERDEEN ST 6640 S JUSTINE ST 1607 W 63RD ST 5830 S ELIZABETH ST 6719 S ABERDEEN ST 6412 S SHOP ST 5219 S WOOD ST 5219 S WOOD ST 5242 S PEORIA ST 1523 W 59TH ST 5314 S ASHLAND AVE 6347 S CARPENTER ST 1324 W 63RD ST 1101 W 63RD ST 1101 W 63RD ST 1401 W 63RD ST 1593 S ABERDEEN ST 5735 S ABERDEEN ST 5735 S SANGAMON ST 5735 S SANGAMON ST 5712 S LOOMIS BLVD 6618 S BISHOP ST 12124 W 68TH PL 6129 S ADA ST 6233 S ABERDEEN ST 6233 S ABERDEEN ST 6233 S ABERDEEN ST 6235 CARPENTER ST 6410 S HOYNE AVE 6424 S CLAREMONT AVE 6445 S LAREMONT AVE 6445 S LAREMONT AVE | Owned by City | RS-3 RT-4 RS-3 RS-3 RS-3 RS-3 RS-3 RS-3 RS-3 RS-3 | 16 WEST ENGLEWOOD 16 MEST ENGLEWOOD 16 NEW CITY 16 ENGLEWOOD 16 NEW CITY 16 ENGLEWOOD 16 NEW CITY 16 ENGLEWOOD 16 WEST ENGLEWOOD 16 CHICAGO LAWN 16 ENGLEWOOD | Unverified Unverified Unverified Unverified Unverified Verified Verified Verified Verified Unverified | 6/4/1967 |
| 20-20-115-036-0000 20-20-117-002-0000 20-20-20-040-0000 20-20-116-031-0000 20-19-207-002-0000 20-19-207-002-0000 20-19-207-002-0000 20-20-402-007-0000 20-20-110-044-0000 20-17-301-002-0000 20-17-301-002-0000 20-17-301-002-0000 20-17-301-002-0000 20-17-329-037-0000 20-20-203-0000 20-17-329-037-0000 20-17-139-0000 20-17-217-026-0000 20-17-217-026-0000 20-17-217-018-0000 20-17-321-018-0000 20-17-321-018-0000 20-17-418-016-0000 20-17-418-016-0000 20-17-418-016-0000 20-17-418-016-0000 20-17-112-027-0000 20-19-108-026-0000 20-19-108-026-0000 20-19-108-026-0000 20-17-225-013-0000 20-17-225-013-0000 | 6419 S JUSTINE ST 6530 S LOOMIS BLVD 6603 S JUSTINE ST 6323 S ABERDEEN ST 6640 S JUSTINE ST 1607 W 63RD ST 5830 S ELIZABETH ST 6719 S ABERDEEN ST 6452 S BISHOP ST 5219 S WOOD ST 5219 S WOOD ST 5243 P 600 ST 5243 W 59TH ST 1523 W 59TH ST 1524 W 63RD ST 1101 W 63RD ST 1401 W 63RD ST 1401 W 63RD ST 1579 S MAY ST 579 S MAY ST 5793 S ABERDEEN ST 5735 S SANGAMON ST 5712 S LOOMIS BLVD 6618 S BISHOP ST 2124 W 68TH PL 6129 S ADA ST 6233 S ABERDEEN ST 6127 S ABERDEEN ST 6128 S ADA ST 6128 S ADA ST 6128 S ADA ST 6127 S ABERDEEN ST 6127 S ABERDEEN ST 6127 S ABERDEEN ST 6127 S ABERDEEN ST 6128 S ADA ST 6129 S ADA ST | Owned by City | RS-3 RT-4 RS-3 RS-3 RS-3 RS-3 RS-3 RS-3 RS-3 RS-3 | 16 WEST ENGLEWOOD 16 WEST ENGLEWOOD 16 WEST ENGLEWOOD 16 ENGLEWOOD 16 ENGLEWOOD 16 WEST ENGLEWOOD 16 WEST ENGLEWOOD 16 WEST ENGLEWOOD 16 WEST ENGLEWOOD 16 WEST ENGLEWOOD 16 WEST ENGLEWOOD 16 CENGLEWOOD 16 ENGLEWOOD 16 CENGLEWOOD 16 ENGLEWOOD | Unverified Unverified Unverified Unverified Unverified Verified Verified Verified Verified Unverified Unverified Unverified Unverified Unverified Partially Verified Partially Verified Partially Verified Unverified | 6/4/1967 |
| 202-0115-036-0000 20-20-117-002-0000 20-20-140-0000 20-20-140-0000 20-19-207-002-0000 20-17-30-02-0000 20-17-319-024-0000 20-17-319-024-0000 20-17-310-024-0000 20-17-31-024-0000 20-17-31-02-0000 20-17-31-02-0000 20-17-321-03-0000 20-20-30-20-0000 20-17-321-03-0000 20-17-321-03-0000 20-17-321-03-0000 20-17-321-03-0000 20-17-321-03-0000 20-17-321-03-0000 20-17-321-03-0000 20-17-321-03-0000 20-17-321-03-0000 20-17-321-03-0000 20-17-321-03-0000 20-17-321-03-0000 20-17-321-03-0000 20-17-321-03-0000 20-17-321-03-0000 20-17-321-03-0000 20-17-321-03-0000 20-17-321-03-0000 20-17-321-03-0000 20-17-321-03-0000 20-17-321-03-0000 20-17-321-03-0000 20-17-321-03-0000 20-17-321-03-0000 20-17-321-03-0000 20-17-321-03-0000 20-17-321-03-0000 20-17-321-03-0000 20-17-325-035-0000 | 6419 S JUSTINE ST 6530 S LOOMIS BLVD 6603 S JUSTINE ST 6323 S ABERDEEN ST 6640 S JUSTINE ST 1607 W 63RD ST 5830 S ELIZABETH ST 6719 S ABERDEEN ST 6452 S BISHOP ST 5219 S WOOD ST 5219 S WOOD ST 5243 S PEORIA ST 1523 W 597H ST 5314 S ASHLAND AVE 6447 S CARPENTER ST 1324 W 63RD ST 1101 W 63RD ST 1401 W 63RD ST 1507 S ABERDEEN ST 5759 S MAY ST 5937 S ABERDEEN ST 5735 S SAMS AND ST 5712 S LOOMIS BLVD 6618 S BISHOP ST 1214 W 63RT PL 6129 S ADA ST 6233 S ABERDEEN ST 5736 S ABERDEEN ST 5712 S ABERDEEN ST 5712 S ABERDEEN ST 5804 S CARPENTER ST 6410 S HOYNE AVE 6445 S LAREMONT AVE 6445 S MAY ST 5804 S CARPENTER ST 6410 S HOYNE AVE 6445 S MAY ST 5804 S ABERDEEN ST 5804 S CARPENTER ST 6410 S HOYNE AVE 6445 S MAY ST 5804 S ABERDEEN ST | Owned by City | RS-3 RT-4 RS-3 RS-3 RS-3 RS-3 RS-3 RS-3 RS-3 RS-3 | 16 WEST ENGLEWOOD 16 WEST ENGLEWOOD 16 WEST ENGLEWOOD 16 ENGLEWOOD 16 WEST ENGLEWOOD 16 NEW CITY 16 ENGLEWOOD 16 NEW CITY 16 ENGLEWOOD 16 WEST ENGLEWOOD 16 WEST ENGLEWOOD 16 WEST ENGLEWOOD 16 WEST ENGLEWOOD 16 CHICLAGO LAWN 16 ENGLEWOOD | Unverified Unverified Unverified Unverified Unverified Verified Verified Verified Verified Unverified Unverified Unverified Unverified Unverified Unverified Unverified Partially Verified Partially Verified Unverified | 6/4/1967 |
| 20-20-115-036-0000 20-20-117-002-0000 20-20-20-040-0000 20-20-116-031-0000 20-19-207-002-0000 20-17-130-024-0000 20-20-402-007-0000 20-20-402-007-0000 20-17-310-02-0000 20-17-310-02-0000 20-17-310-02-0000 20-17-310-02-0000 20-17-310-02-0000 20-17-310-02-0000 20-17-310-02-0000 20-17-310-0000 20-17-310-0000 20-17-310-0000 20-17-310-0000 20-17-310-0000 20-17-310-0000 20-17-310-0000 20-17-310-0000 20-17-310-0000 20-17-310-0000 20-17-310-0000 20-17-310-0000 20-17-310-0000 20-17-310-0000 20-17-310-0000 20-17-310-0000 20-17-310-0000 20-17-310-0000 20-17-310-0000 20-17-310-0000 20-17-310-0000 20-17-310-0000 20-17-310-0000 20-17-310-0000 20-17-310-0000 20-17-310-0000 20-17-310-0000 20-17-310-0000 20-17-310-0000 20-17-310-0000 20-17-310-0000 20-17-326-013-0000 20-17-326-013-0000 20-17-326-013-0000 20-17-326-035-0000 20-20-109-035-0000 | 6419 S JUSTINE ST 6530 S LOOMIS BLVD 6603 S JUSTINE ST 6323 S ABERDEEN ST 6640 S JUSTINE ST 16670 W 63RD ST 5830 S ELIZABETH ST 6719 S ABERDEEN ST 6412 S SHOP ST 5219 S WOOD ST 5219 S WOOD ST 5245 S PEORIA ST 1323 W 59TH ST 5314 S ASHLAND AVE 6347 S CARPENTER ST 1324 W 63RD ST 1101 W 63RD ST 1101 W 63RD ST 1401 W 63RD ST 1593 S ABERDEEN ST 5735 S ABERDEEN ST 5735 S SANGAMON ST 5735 S SANGAMON ST 5712 S LOOMIS BLVD 6618 S BISHOP ST 12124 W 68TH PL 6129 S ADA ST 6233 S ABERDEEN ST 6233 S ABERDEEN ST 6235 CARPENTER ST 6410 S HOYNE AVE 6445 S MAY ST 5804 S CARPENTER ST 6410 S HOYNE AVE 6445 S MAY ST 5804 S CARPENTER ST 6410 S HOYNE AVE 6445 S MAY ST 5804 S CARPENTER ST 6410 S HOYNE AVE 6445 S MAY ST 5804 S CARPENTER ST 6410 S HOYNE AVE 6445 S MAY ST 5804 S CARPENTER ST 6410 S HOYNE AVE 6445 S LAFLIN ST 6245 S LAFLIN ST | Owned by City | RS-3 RT-4 RS-3 RS-3 RS-3 RS-3 RS-3 RS-3 RS-3 RS-3 | 16 WEST ENGLEWOOD 16 MEST ENGLEWOOD 16 MEST ENGLEWOOD 16 NEW CITY 16 ENGLEWOOD 16 NEW CITY 16 ENGLEWOOD 16 NEW CITY 16 ENGLEWOOD 16 WEST ENGLEWOOD 16 CHICAGO LAWN 16 ENGLEWOOD 16 WEST ENGLEWOOD | Unverified Unverified Unverified Unverified Unverified Verified Verified Verified Verified Unverified Unverified Unverified Unverified Unverified Partially Verified Partially Verified Partially Verified Unverified | 6/4/1967 |
| 20-20-115-036-0000 20-20-117-002-0000 20-20-10000 20-20-116-031-0000 20-19-207-002-0000 20-19-207-002-0000 20-19-207-002-0000 20-110-044-0000 20-20-110-044-0000 20-17-301-002-0000 20-17-301-002-0000 20-17-301-002-0000 20-17-301-002-0000 20-17-329-037-0000 20-20-203-000-0000 20-17-217-026-0000 20-17-217-026-0000 20-17-217-026-0000 20-17-217-018-0000 20-17-217-018-0000 20-17-217-018-0000 20-17-217-018-0000 20-17-217-018-0000 20-17-217-018-0000 20-17-217-018-0000 20-17-217-018-0000 20-17-217-018-0000 20-17-217-018-0000 20-17-217-018-0000 20-17-226-019-0000 20-17-226-019-0000 20-17-226-019-0000 20-17-226-019-0000 20-17-226-019-0000 20-17-226-019-0000 20-17-326-019-0000 20-17-326-019-0000 20-17-326-019-0000 20-17-326-019-0000 20-17-326-019-0000 20-17-326-035-0000 20-20-019-035-0000 20-19-035-00000 20-19-046-017-0000 | 6419 S JUSTINE ST 6530 S LOOMIS BLVD 6603 S JUSTINE ST 6232 S ABERDEEN ST 6640 S JUSTINE ST 1607 W 63RD ST 5830 S ELIZABETH ST 6719 S ABERDEEN ST 6452 S BISHOP ST 5219 S WOOD ST 5249 S FOOR ST 1523 W 59TH ST 1523 W 59TH ST 1524 W 63RD ST 1011 W 63RD ST 1101 W 63RD ST 1214 W 63RD ST 1257 S ABERDEEN ST 1258 S MORGAN ST 1259 S MAY ST 1259 S MAY ST 1259 S MAY ST 1272 S LOOMIS BLVD 6618 S BISHOP ST 12124 W 68TH PL 1212 S ADA ST 1223 S ABERDEEN ST 1224 S CLAREMONT AVE 1245 S CLAREMONT AVE 1245 S CLAREMONT AVE 1245 S LAFLIN ST 1245 S LAFLIN ST 1246 S LAFLIN ST 1246 S LAFLIN ST 1246 S S LAFLIN ST 1246 S S LAFLIN ST 1246 S S ABERDEEN ST 1246 S S LAFLIN ST 1246 S S ABLIN ST 1257 S ABLIN ST 1257 S ABLIN ST 1246 S S ABLIN ST 1246 S S ABLIN ST 1257 S ABLIN ST | Owned by City | RS-3 RT-4 RS-3 RS-3 RS-3 RS-3 RS-3 RS-3 RS-3 RS-3 | 16 WEST ENGLEWOOD 16 WEST ENGLEWOOD 16 ENGLEWOOD 16 ENGLEWOOD 16 WEST ENGLEWOOD 16 NEST ENGLEWOOD 16 WEST ENGLEWOOD 16 WEST ENGLEWOOD 16 WEST ENGLEWOOD | Unverified Unverified Unverified Unverified Unverified Verified Verified Verified Verified Unverified Unverified Unverified Unverified Unverified Unverified Partially Verified Partially Verified Partially Verified Unverified Partially Verified Partially Verified Partially Verified | 6/4/1967 |
| 20-20-115-036-0000 20-20-117-002-0000 20-20-20-040-0000 20-20-116-031-0000 20-19-207-002-0000 20-17-130-024-0000 20-20-402-007-0000 20-20-402-007-0000 20-17-310-02-0000 20-17-310-02-0000 20-17-310-02-0000 20-17-310-02-0000 20-17-310-02-0000 20-17-310-02-0000 20-17-310-02-0000 20-17-310-0000 20-17-310-0000 20-17-310-0000 20-17-310-0000 20-17-310-0000 20-17-310-0000 20-17-310-0000 20-17-310-0000 20-17-310-0000 20-17-310-0000 20-17-310-0000 20-17-310-0000 20-17-310-0000 20-17-310-0000 20-17-310-0000 20-17-310-0000 20-17-310-0000 20-17-310-0000 20-17-310-0000 20-17-310-0000 20-17-310-0000 20-17-310-0000 20-17-310-0000 20-17-310-0000 20-17-310-0000 20-17-310-0000 20-17-310-0000 20-17-310-0000 20-17-310-0000 20-17-310-0000 20-17-310-0000 20-17-326-013-0000 20-17-326-013-0000 20-17-326-013-0000 20-17-326-035-0000 20-20-109-035-0000 | 6419 S JUSTINE ST 6530 S LOOMIS BLVD 6603 S JUSTINE ST 6323 S ABERDEEN ST 6640 S JUSTINE ST 16670 W 63RD ST 5830 S ELIZABETH ST 6719 S ABERDEEN ST 6412 S SHOP ST 5219 S WOOD ST 5219 S WOOD ST 5245 S PEORIA ST 1323 W 59TH ST 5314 S ASHLAND AVE 6347 S CARPENTER ST 1324 W 63RD ST 1101 W 63RD ST 1101 W 63RD ST 1401 W 63RD ST 1593 S ABERDEEN ST 5735 S ABERDEEN ST 5735 S SANGAMON ST 5735 S SANGAMON ST 5712 S LOOMIS BLVD 6618 S BISHOP ST 12124 W 68TH PL 6129 S ADA ST 6233 S ABERDEEN ST 6233 S ABERDEEN ST 6235 CARPENTER ST 6410 S HOYNE AVE 6445 S MAY ST 5804 S CARPENTER ST 6410 S HOYNE AVE 6445 S MAY ST 5804 S CARPENTER ST 6410 S HOYNE AVE 6445 S MAY ST 5804 S CARPENTER ST 6410 S HOYNE AVE 6445 S MAY ST 5804 S CARPENTER ST 6410 S HOYNE AVE 6445 S MAY ST 5804 S CARPENTER ST 6410 S HOYNE AVE 6445 S LAFLIN ST 6245 S LAFLIN ST | Owned by City | RS-3 RT-4 RS-3 RS-3 RS-3 RS-3 RS-3 RS-3 RS-3 RS-3 | 16 WEST ENGLEWOOD 16 MEST ENGLEWOOD 16 MEST ENGLEWOOD 16 NEW CITY 16 ENGLEWOOD 16 NEW CITY 16 ENGLEWOOD 16 NEW CITY 16 ENGLEWOOD 16 WEST ENGLEWOOD 16 CHICAGO LAWN 16 ENGLEWOOD 16 WEST ENGLEWOOD | Unverified Unverified Unverified Unverified Unverified Verified Verified Verified Verified Unverified Unverified Unverified Unverified Unverified Partially Verified Partially Verified Partially Verified Unverified | 6/4/1967 |
| 20-20-115-036-0000 20-20-117-002-0000 20-20-10000 20-20-116-031-0000 20-19-207-002-0000 20-19-207-002-0000 20-19-207-002-0000 20-110-044-0000 20-20-110-044-0000 20-17-301-002-0000 20-17-301-002-0000 20-17-301-002-0000 20-17-301-002-0000 20-17-329-037-0000 20-20-203-000-0000 20-17-217-026-0000 20-17-217-026-0000 20-17-217-026-0000 20-17-217-018-0000 20-17-217-018-0000 20-17-217-018-0000 20-17-217-018-0000 20-17-217-018-0000 20-17-217-018-0000 20-17-217-018-0000 20-17-217-018-0000 20-17-217-018-0000 20-17-217-018-0000 20-17-217-018-0000 20-17-226-019-0000 20-17-226-019-0000 20-17-226-019-0000 20-17-226-019-0000 20-17-226-019-0000 20-17-226-019-0000 20-17-326-019-0000 20-17-326-019-0000 20-17-326-019-0000 20-17-326-019-0000 20-17-326-019-0000 20-17-326-035-0000 20-20-019-035-0000 20-19-035-00000 20-19-046-017-0000 | 6419 S JUSTINE ST 6530 S LOOMIS BLVD 6603 S JUSTINE ST 6232 S ABERDEEN ST 6640 S JUSTINE ST 1607 W 63RD ST 5830 S ELIZABETH ST 6719 S ABERDEEN ST 6452 S BISHOP ST 5219 S WOOD ST 5249 S FOOR ST 1523 W 59TH ST 1523 W 59TH ST 1524 W 63RD ST 1011 W 63RD ST 1101 W 63RD ST 1214 W 63RD ST 1257 S ABERDEEN ST 1258 S MORGAN ST 1259 S MAY ST 1259 S MAY ST 1259 S MAY ST 1272 S LOOMIS BLVD 6618 S BISHOP ST 12124 W 68TH PL 1212 S ADA ST 1223 S ABERDEEN ST 1224 S CLAREMONT AVE 1245 S CLAREMONT AVE 1245 S CLAREMONT AVE 1245 S LAFLIN ST 1245 S LAFLIN ST 1246 S S ABERDEEN ST 1245 S LAFLIN ST 1246 S LAFLIN ST 1246 S LAFLIN ST 1246 S S LAFLIN ST 1246 S S ABERDEEN ST 1246 S LAFLIN ST 1246 S LAFLIN ST 1257 S ABERDEEN ST 1246 S LAFLIN ST 1246 S LAFLIN ST 1257 S ABERDEEN ST 1246 S LAFLIN ST 1246 S S LAFLIN ST 1257 S ABERDEEN ST 1246 S LAFLIN ST 1246 S S LAFLIN ST | Owned by City | RS-3 RT-4 RS-3 RS-3 RS-3 RS-3 RS-3 RS-3 RS-3 RS-3 | 16 WEST ENGLEWOOD 16 WEST ENGLEWOOD 16 ENGLEWOOD 16 ENGLEWOOD 16 WEST ENGLEWOOD 16 NEST ENGLEWOOD 16 WEST ENGLEWOOD 16 WEST ENGLEWOOD 16 WEST ENGLEWOOD | Unverified Unverified Unverified Unverified Unverified Verified Verified Verified Verified Unverified Unverified Unverified Unverified Unverified Unverified Partially Verified Partially Verified Partially Verified Unverified Partially Verified Partially Verified Partially Verified | 6/4/1967 |
| 202-0115-036-0000 20-20-117-002-0000 20-20-140-0000 20-20-140-0000 20-20-140-0000 20-19-207-002-0000 20-17-319-024-0000 20-20-402-007-0000 20-20-110-044-0000 20-07-412-008-0000 20-17-310-02-0000 20-17-310-02-0000 20-17-310-02-0000 20-17-310-02-0000 20-17-310-02-0000 20-17-310-02-0000 20-17-310-0000 20-17-310-0000 20-17-117-026-0000 20-17-211-012-0000 20-17-211-012-0000 20-17-211-013-0000 20-17-311-030-0000 20-17-311-030-0000 20-17-311-030-0000 20-17-311-030-0000 20-17-311-030-0000 20-17-311-030-0000 20-17-311-030-0000 20-17-311-030-0000 20-17-311-030-0000 20-17-311-030-0000 20-17-311-030-0000 20-17-311-030-0000 20-17-311-030-0000 20-17-311-030-0000 20-17-311-030-0000 20-17-311-030-0000 20-17-311-030-0000 20-17-311-030-0000 20-17-312-030-0000 20-19-315-03000 20-19-305-0000 20-19-406-017-0000 20-19-406-017-0000 20-19-406-017-0000 20-19-406-017-0000 | 6419 S JUSTINE ST 6530 S LOOMIS BLVD 6603 S JUSTINE ST 6323 S ABERDEEN ST 6640 S JUSTINE ST 1607 W 63RD ST 5830 S ELIZABETH ST 6719 S ABERDEEN ST 6452 S BISHOP ST 5219 S WOOD ST 5219 S WOOD ST 52624 S PEORIA ST 1523 W 597H ST 5314 S ASHLAND AVE 6437 S CARPENTER ST 1324 W 63RD ST 1101 W 63RD ST 1401 W 63RD ST 15759 S MAY ST 5937 S ABERDEEN ST 5759 S MAY ST 5937 S ABERDEEN ST 57315 S ABERDEEN ST 5732 S S ABERDEEN ST 5732 S ABERDEEN ST 5732 S ABERDEEN ST 5732 S ABERDEEN ST 5734 S ABERDEEN ST 5735 S ABERDEEN ST 5736 S ABERDEEN ST 5640 S CARPENTER ST 6410 S HOYNE AVE 6445 S MAY ST 5804 S CARPENTER ST 6410 S HOYNE AVE 6445 S MAY ST 5804 S ABERDEEN ST 5804 S CARPENTER ST 6410 S HOYNE AVE 6445 S MAY ST 5804 S ABERDEEN ST 6426 S LAFLIN ST 6426 S LAFLIN ST 6426 S LAFLIN ST 6735 S PAULINA ST 6735 S PAULINA ST 6735 S PAULINA ST 6741 S SEELEY AVE | Owned by City | RS-3 RT-4 RS-3 RS-3 RS-3 RS-3 RS-3 RS-3 RS-3 RS-3 | 16 WEST ENGLEWOOD 16 WEST ENGLEWOOD 16 WEST ENGLEWOOD 16 ENGLEWOOD 16 WEST ENGLEWOOD 16 NEW CITY 16 ENGLEWOOD 16 NEW CITY 16 ENGLEWOOD 16 WEST ENGLEWOOD 16 WEST ENGLEWOOD 16 WEST ENGLEWOOD 16 WEST ENGLEWOOD | Unverified Unverified Unverified Unverified Unverified Verified Verified Verified Verified Unverified Unverified Unverified Unverified Unverified Unverified Unverified Partially Verified Partially Verified Unverified | 6/4/1967 |
| 20-20-115-036-0000 20-20-117-002-0000 20-20-20-040-0000 20-20-116-031-0000 20-19-207-002-0000 20-19-207-002-0000 20-19-207-002-0000 20-20-110-044-0000 20-20-110-044-0000 20-17-301-002-0000 20-17-301-002-0000 20-17-301-002-0000 20-17-301-002-0000 20-17-329-037-0000 20-20-203-0000 20-17-329-037-0000 20-17-217-026-0000 20-17-217-026-0000 20-17-217-026-0000 20-17-217-018-0000 20-17-318-018-0000 20-17-318-018-0000 20-17-321-018-0000 20-17-418-016-0000 20-17-418-016-0000 20-17-321-018-0000 20-17-321-018-0000 20-17-321-018-0000 20-17-321-018-0000 20-17-321-018-0000 20-17-321-018-0000 20-17-321-019-0000 20-17-321-019-0000 20-17-321-019-0000 20-17-321-019-0000 20-17-321-019-0000 20-17-321-019-0000 20-17-321-019-0000 20-19-108-026-0000 20-19-09-017-0000 20-19-108-035-0000 20-19-09-035-0000 20-19-108-017-0000 20-17-308-043-0000 | 6419 S JUSTINE ST 6530 S LOOMIS BLVD 6603 S JUSTINE ST 6232 S ABERDEEN ST 6640 S JUSTINE ST 1607 W 63RD ST 5830 S ELIZABETH ST 6719 S ABERDEEN ST 6452 S BISHOP ST 5219 S WOOD ST 5219 S WOOD ST 5245 S PEORIA ST 1523 W 59TH ST 1314 S ASHLAND AVE 6347 S CARPENTER ST 1324 W 63RD ST 1011 W 63RD ST 1011 W 63RD ST 5795 S MAY ST 5793 S ABERDEEN ST 5793 S ABERDEEN ST 5712 S LOOMIS BLVD 6618 S BISHOP ST 2124 W 68TH PL 6129 S ADA ST 6233 S ABERDEEN ST 6127 S ABERDEEN ST 6127 S ABERDEEN ST 6127 S ABERDEEN ST 6127 S ABERDEEN ST 6128 S ADA ST 6245 S LAFLIN ST 6426 S LAFLIN ST 6426 S LAFLIN ST 6426 S LAFLIN ST 6426 S LAFLIN ST 6435 S LAFLIN ST 6431 S SELLEY AVE 1134 W 65TH ST 1524 W 61ST ST | Owned by City | RS-3 RT-4 RS-3 RS-3 RS-3 RS-3 RS-3 RS-3 RS-3 RS-3 | 16 WEST ENGLEWOOD 16 WEST ENGLEWOOD 16 WEST ENGLEWOOD | Unverified Unverified Unverified Unverified Unverified Verified Verified Verified Verified Unverified Unverified Unverified Unverified Unverified Partially Verified Partially Verified Partially Verified Unverified Partially Verified Unverified Partially Verified Partially Verified Partially Verified Partially Verified Partially Verified Partially Verified | 6/4/1967 |
| 202-0115-036-0000 20-20-117-002-0000 20-20-107-002-0000 20-20-116-031-0000 20-19-207-002-0000 20-17-319-024-0000 20-20-402-007-0000 20-20-402-007-0000 20-20-110-044-0000 20-07-412-008-0000 20-17-213-024-0000 20-17-213-024-0000 20-17-230-0000 20-17-230-0000 20-17-329-037-0000 20-20-201-009-0000 20-17-217-026-0000 20-17-217-026-0000 20-17-218-0000 20-17-218-0000 20-17-218-0000 20-17-218-0000 20-17-218-0000 20-17-218-0000 20-17-218-0000 20-17-218-0000 20-17-218-0000 20-17-218-0000 20-17-218-0000 20-17-218-018-0000 20-17-218-018-0000 20-17-218-018-0000 20-17-218-018-0000 20-17-218-018-0000 20-17-218-018-0000 20-17-218-018-0000 20-17-18-018-0000 20-17-18-018-0000 20-17-18-018-0000 20-17-18-018-0000 20-17-18-018-0000 20-17-18-018-0000 20-17-18-018-0000 20-17-18-018-0000 20-17-18-018-0000 20-17-18-018-0000 20-17-18-018-0000 20-17-18-018-0000 20-17-18-0000 20-17-18-0000 20-17-18-0000 20-17-18-0000 20-17-18-0000 20-17-18-0000 20-17-308-043-0000 20-17-308-043-0000 20-17-308-043-0000 | 6419 S JUSTINE ST 6530 S LOOMIS BLVD 6603 S JUSTINE ST 6323 S ABERDEEN ST 6640 S JUSTINE ST 1607 W 63RD ST 5830 S ELIZABETH ST 6719 S ABERDEEN ST 6452 S BISHOP ST 5219 S WOOD ST 5219 S WOOD ST 52624 S PEORIA ST 1523 W 59TH ST 5314 S ASHLAND AVE 6347 S CARPENTER ST 1324 W 63RD ST 1101 W 63RD ST 1401 W 63RD ST 1507 S ABERDEEN ST 5759 S MAY ST 5759 S MAY ST 5737 S ABERDEEN ST 5731 S ABERDEEN ST 5732 S SAMS AND ST 5712 S LOOMIS BLVD 6618 S BISHOP ST 1214 W 63RT HD 6129 S ADA ST 6233 S ABERDEEN ST 5233 S ABERDEEN ST 5335 S ABERDEEN ST 5424 W 63RT HD 6129 S ADA ST 6245 S LAREMONT AVE 6445 S MAY ST 5804 S CARPENTER ST 6410 S HOYNE AVE 6445 S MAY ST 5804 S ABERDEEN ST 6426 S LAFLIN ST 6426 S LAFLIN ST 6426 S LAFLIN ST 6735 S PAULINA ST 6441 S SEELEY AVE 1134 W 59TH ST 1524 W 61ST ST 6101 S RACINE AVE | Owned by City | RS-3 RT-4 RS-3 RS-3 RS-3 RS-3 RS-3 RS-3 RS-3 RS-3 | 16 WEST ENGLEWOOD 16 NEW CITY 16 ENGLEWOOD 16 NEW CITY 16 ENGLEWOOD 16 WEST ENGLEWOOD 16 WEST ENGLEWOOD 16 WEST ENGLEWOOD 16 WEST ENGLEWOOD | Unverified Unverified Unverified Unverified Unverified Verified Verified Verified Verified Unverified Unverified Unverified Unverified Unverified Unverified Unverified Partially Verified Partially Verified Unverified Partially Verified Unverified | 6/4/1967 |
| 20-20-115-036-0000 20-20-117-002-0000 20-20-20-040-0000 20-20-116-031-0000 20-19-207-002-0000 20-17-130-024-0000 20-20-402-007-0000 20-20-110-044-0000 20-20-110-044-0000 20-17-213-024-0000 20-17-310-002-0000 20-17-310-002-0000 20-17-310-0000 20-17-310-0000 20-17-310-0000 20-17-310-0000 20-17-310-0000 20-17-310-0000 20-17-310-0000 20-17-310-0000 20-17-310-0000 20-17-310-0000 20-17-310-0000 20-17-310-0000 20-17-310-0000 20-17-310-0000 20-17-310-0000 20-17-310-0000 20-17-310-0000 20-17-310-0000 20-17-310-0000 20-17-310-0000 20-17-310-0000 20-17-310-0000 20-17-310-0000 20-17-310-0000 20-17-310-0000 20-17-310-0000 20-17-310-0000 20-17-310-0000 20-17-310-0000 20-17-310-0000 20-17-310-0000 20-17-310-0000 20-17-310-0000 20-17-310-0000 20-17-310-0000 20-17-310-0000 20-17-310-0000 20-17-310-0000 20-17-310-0000 20-17-310-0000 20-17-310-0000 20-17-310-0000 20-17-310-0000 20-17-310-0000 20-17-310-0000 20-17-310-0000 20-17-310-0000 20-17-310-0000 20-17-310-0000 20-17-310-0000 20-17-310-0000 20-17-310-0000 20-17-310-0000 | 6419 S JUSTINE ST 6530 S LOOMIS BLVD 6603 S JUSTINE ST 6323 S ABERDEEN ST 6640 S JUSTINE ST 1607 W 63RD ST 5830 S ELIZABETH ST 6719 S ABERDEEN ST 6412 S SHOP ST 5219 S WOOD ST 5219 S WOOD ST 5242 S PEORIA ST 1323 W 59TH ST 5314 S ASHLAND AVE 6347 S CARPENTER ST 1324 W 63RD ST 1101 W 63RD ST 1101 W 63RD ST 1101 W 63RD ST 1201 S MAY ST 5203 S ABERDEEN ST 5203 S ABERDEEN ST 5212 W 68TH PL 6129 S ADA ST 6233 S ABERDEEN ST 6212 S ABERDEEN ST 6210 S HOYNE AVE 6424 S CLAREMONT AVE 6424 S CLAREMONT AVE 6445 S MAY ST 5804 S CARPENTER ST 6410 S HOYNE AVE 6425 S LAFLIN ST 6426 S LAFLIN ST 6435 S PAULINA ST 6441 S SEELEY AVE 1134 W 59TH ST 1524 W 65TS ST 1610 S RACINE AVE 5759 S ELIZABETH ST | Owned by City | RS-3 RT-4 RS-3 RS-3 RS-3 RS-3 RS-3 RS-3 RS-3 RS-3 | 16 WEST ENGLEWOOD 16 MEST ENGLEWOOD 16 NEW CITY 16 ENGLEWOOD 16 WEST ENGLEWOOD 16 WEST ENGLEWOOD | Unverified Unverified Unverified Unverified Unverified Verified Verified Verified Verified Unverified Unverified Unverified Unverified Unverified Partially Verified Partially Verified Partially Verified Unverified Partially Verified Unverified Partially Verified Partially Verified Partially Verified Partially Verified Unverified | 6/4/1967 |
| 202-0115-036-0000 20-20-117-002-0000 20-20-107-002-0000 20-20-116-031-0000 20-19-207-002-0000 20-17-319-024-0000 20-20-402-007-0000 20-20-402-007-0000 20-20-110-044-0000 20-07-412-008-0000 20-17-213-024-0000 20-17-213-024-0000 20-17-230-0000 20-17-230-0000 20-17-329-037-0000 20-20-201-009-0000 20-17-217-026-0000 20-17-217-026-0000 20-17-218-0000 20-17-218-0000 20-17-218-0000 20-17-218-0000 20-17-218-0000 20-17-218-0000 20-17-218-0000 20-17-218-0000 20-17-218-0000 20-17-218-0000 20-17-218-0000 20-17-218-018-0000 20-17-218-018-0000 20-17-218-018-0000 20-17-218-018-0000 20-17-218-018-0000 20-17-218-018-0000 20-17-218-018-0000 20-17-18-018-0000 20-17-18-018-0000 20-17-18-018-0000 20-17-18-018-0000 20-17-18-018-0000 20-17-18-018-0000 20-17-18-018-0000 20-17-18-018-0000 20-17-18-018-0000 20-17-18-018-0000 20-17-18-018-0000 20-17-18-018-0000 20-17-18-0000 20-17-18-0000 20-17-18-0000 20-17-18-0000 20-17-18-0000 20-17-18-0000 20-17-308-043-0000 20-17-308-043-0000 20-17-308-043-0000 | 6419 S JUSTINE ST 6530 S LOOMIS BLVD 6603 S JUSTINE ST 6323 S ABERDEEN ST 6640 S JUSTINE ST 1607 W 63RD ST 5830 S ELIZABETH ST 6719 S ABERDEEN ST 6452 S BISHOP ST 5219 S WOOD ST 5219 S WOOD ST 52624 S PEORIA ST 1523 W 59TH ST 5314 S ASHLAND AVE 6347 S CARPENTER ST 1324 W 63RD ST 1101 W 63RD ST 1401 W 63RD ST 1507 S ABERDEEN ST 5759 S MAY ST 5737 S ABERDEEN ST 5731 S ABERDEEN ST 5731 S ABERDEEN ST 5732 S SAMS AND ST 12124 W 63RD ST 1214 W 63RD ST 1214 W 63RD ST 1214 W 63RT PL 6129 S ADA ST 6233 S ABERDEEN ST 5804 S CARPENTER ST 6410 S HOYNE AVE 6445 S MAY ST 5804 S CARPENTER ST 6410 S HOYNE AVE 6445 S MAY ST 5804 S ABERDEEN ST 5804 S ABERDEEN ST 6426 S LAFLIN ST 6426 S LAFLIN ST 6426 S LAFLIN ST 6426 S LAFLIN ST 6735 S PAULINA ST 6441 S SEELEY AVE 1134 W 59TH ST 1524 W 61ST ST 6101 S RACINE AVE | Owned by City | RS-3 RT-4 RS-3 RS-3 RS-3 RS-3 RS-3 RS-3 RS-3 RS-3 | 16 WEST ENGLEWOOD 16 NEW CITY 16 ENGLEWOOD 16 NEW CITY 16 ENGLEWOOD 16 WEST ENGLEWOOD 16 WEST ENGLEWOOD 16 WEST ENGLEWOOD 16 WEST ENGLEWOOD | Unverified Unverified Unverified Unverified Unverified Verified Verified Verified Verified Unverified Unverified Unverified Unverified Unverified Unverified Unverified Partially Verified Partially Verified Unverified Partially Verified Unverified | 6/4/1967 |

| 20-17-402-048-0000 | | | | | | |
|---------------------------------------------------------------------------------------------------------------------------------------------------------------------------------------------------------------------------------------------------------------------------------------------------------------------------------------------------------------------------------------------------------------------------------------------------------------------------------------------------------------------------------------------------------------------------------------------------------------------------------------------------------------------------------------------------------------------------------------------------------------------------------------------------------------------------------------------------------------------------------------------------------------------------------------------------------------------------------------------------------------------------------------------------------------------------------------------------------------------------------|--------------------------------------------------------------------------------------------------------------------------------------------------------------------------------------------------------------------------------------------------------------------------------------------------------------------------------------------------------------------------------------------------------------------------------------------------------------------------------------------------------------------------------------------------------------------------------------------------------------------------------------------------------------------------------------------------------------------------------------------------------------------------------------------------------------------------------------------------------------------------------------------------------------------------------------------------------------------------------------------------------------------------------------------------------------------------------------------------------------------------------------------------------------------------------------------------------------------------------------------------------------------------------------------------------------------------------------------------------------------------------------------------------------------------------------------------------------------------------------------------------------------------------------------------------------------------------------------------------------------------------------------------------------------------------------------------------------------------------------------------------------------------------------------------------------------------------------------------------------------------------------------------------------------------------------------------------------------------------------------------------------------------------------------------------------------------------------------------------------------------------|--------------------------------------------------------------------------------------------------------------------------------------------------------------------------------------------------------------------------------------------------------------------------------------------------------------------------------------------------------------------------------------------------------------------------------------------------------------------------------------------------------------------------------------------------------------------------------------------------------------------------------------------------------------------------------------------------------------------------------------------------------------------------------------------------------------------------------------------------------------------------------------------------------------------------------------------------------------------------------------------------------------------------------------------------------------------------------------------------------------------------------------------------------------------------------------------------------------------------------------------------------------------------------------------------------------------------------------------------------------------------------------------------------------------------------------------------------------------------------------------------------------------------------------------------------------------------------------------------------------------------------------------------------------------------------------------------------------------------------------------------------------------------------------------------------------------------------------------------------------------------------------------------------------------------------------------------------------------------------------------------------------------------------------------------------------------------------------------------------------------------------|--------------------------------------------------------------------------------------------------------------------------------------|-------------------------------------------------------------------------------------------------------------------------------------------------------------------------------------------------------------------------------------------------------------------------------------------------------------------------------------------------------------------------------------------------------------------------------------------------------------------------------------------------------------------------------------------------------------------------------------------------------------------------------------------------------------------------------------------------------------------------------------------------------------------------------------------------------------------------------------------------------------------------------------------------------------------------------------------------------------------------------------------------------------------------------------------------------------------------------------------------------------------------------------------------------------------------------------------------------------------------------------------------------------------------------------------------------------------------------------------------------------------------------------------------------------------------------------------------------------------------------------------------------------------------------------------------------------------------------------------------------------------------------|--------------------------------------------------------------------------------------------------------------------------------------------------------------------------------------------------------------------------------------------------------------------------------------------------------------------------------------------------------------------------------------------------------------------------------------------------------------------------------------------------------------------------------------------------------------------------------------------------------------------------------------------------------------------------------------------------------------------------------------------------------------------------------------------------------------------------------------------------------------------------------------------------------------------------------------------------------------------------------------------------------------------------------------------------------------------------------------------------------------------------------------------------------------------------------------------------------------------------------------------------------------------------------------------------------------------------------------------------------------------------------------------------------------------------------------------------------------------------------------------------------------------------------------------------------------------------------------------------------------------------------------------------------------------------------------------------------------------------------------------------------------------------------------------------------------------------------------------------------------------------------------------------------------------------------------------------------------------------------------------------------------------------------------------------------------------------------------------------------------------------------|-----------------------|
| | 5910 S CARPENTER ST | Owned by City - | B3-1 | 16 ENGLEWOOD | Unverified - | _ |
| 20-19-102-031-0000 | 6324 S BELL AVE | Owned by City - | RS-2 | 16 CHICAGO LAWN | Partially Verified - | |
| 20-17-208-012-0000 | 5629 S RACINE AVE | Owned by City - | RS-3 | 16 ENGLEWOOD | Partially Verified - | |
| 20-17-332-030-0000 | 1220 W 63RD ST | Owned by City - | C1-2 | 16 WEST ENGLEWOOD | Unverified - | |
| 20-20-102-038-0000 | 6342 S BISHOP ST | Owned by City - | RS-3 | 16 WEST ENGLEWOOD | Partially Verified - | |
| 20-17-310-002-0000 | 6003 S LAFLIN ST | Owned by City - | RS-3 | 16 WEST ENGLEWOOD | Unverified - | |
| 20-17-308-042-0000 | 1536 W 61ST ST | Owned by City - | RS-3 | 16 WEST ENGLEWOOD 16 WEST ENGLEWOOD | Partially Verified - Unverified - | - |
| 20-17-304-035-0000 20-17-218-046-0000 | 5930 S ADA ST 5754 S CARPENTER ST | Owned by City - Owned by City - | RS-3 RS-3 | 16 ENGLEWOOD | Unverified - | - |
| 20-20-400-009-0000 | 6721 S RACINE AVE | Owned by City - | RS-3 | 16 ENGLEWOOD | Unverified - | |
| 20-18-431-012-0000 | 6231 S MARSHFIELD AVE | Owned by City - | RS-3 | 16 WEST ENGLEWOOD | Unverified - | - |
| 20-19-313-013-0000 | 6831 S BELL AVE | Owned by City - | M1-1 | 16 CHICAGO LAWN | Unverified - | - |
| 20-07-419-031-0000 | 5316 S WOOD ST | Owned by City - | RS-3 | 16 NEW CITY | Unverified - | |
| 20-17-119-017-0000 | 5741 S BISHOP ST | Owned by City - | RS-3 | 16 WEST ENGLEWOOD | Unverified - | |
| 20-20-400-025-0000 | 6726 S MAY ST | Owned by City - | RS-3 | 16 ENGLEWOOD | Partially Verified - | - |
| 20-17-107-016-0000 | 5535 S ELIZABETH ST | Owned by City - | RS-3 | 16 WEST ENGLEWOOD | Unverified - | |
| 20-16-112-003-0000 20-19-402-023-0000 | 5706 S HALSTED ST 6745 S WOLCOTT AVE | Owned by City - Owned by City - | C1-2 RS-3 | 16 ENGLEWOOD 16 WEST ENGLEWOOD | Partially Verified - Partially Verified - | - |
| 20-07-418-029-0000 | 5312 S HONORE ST | Owned by City - | RS-3 | 16 NEW CITY | Unverified - | _ |
| 20-17-425-041-0000 | 1104 W 63RD ST | Owned by City - | C1-2 | 16 ENGLEWOOD | Unverified - | _ |
| 20-18-215-025-0000 | 5606 S ASHLAND AVE | Owned by City - | B3-2 | 16 WEST ENGLEWOOD | Unverified - | - |
| 20-17-316-028-0000 | 6128 S JUSTINE ST | Owned by City - | RS-3 | 16 WEST ENGLEWOOD | Unverified - | |
| 20-17-123-040-0000 | 5746 S RACINE AVE | Owned by City - | B1-1 | 16 WEST ENGLEWOOD | Unverified - | - |
| 20-20-110-037-0000 | 6434 S BISHOP ST | Owned by City - | RS-3 | 16 WEST ENGLEWOOD | Unverified - | |
| 20-17-115-014-0000 20-20-201-049-0000 | 5633 S ELIZABETH ST 1110 W 64TH ST | Owned by City - | RS-3 RS-3 | 16 WEST ENGLEWOOD 16 ENGLEWOOD | Unverified - Unverified - | - |
| 20-17-402-016-0000 | 5929 S ABERDEEN ST | Owned by City - Owned by City - | RS-3 | 16 ENGLEWOOD | Unverified - | |
| 20-07-409-046-0000 | 5254 S WOLCOTT AVE | Owned by City - | RS-3 | 16 NEW CITY | Unverified - | - |
| 20-07-415-016-0000 | 5241 S MARSHFIELD AVE | Owned by City - | RS-3 | 16 NEW CITY | Unverified - | |
| 20-17-202-020-0000 | 5516 S CARPENTER ST | Owned by City - | RS-3 | 16 ENGLEWOOD | Unverified - | - |
| 20-20-109-010-0000 | 6423 S JUSTINE ST | Owned by City - | RS-3 | 16 WEST ENGLEWOOD | Unverified - | |
| 20-07-417-044-0000 | 5348 S WOLCOTT AVE | Owned by City - | RS-3 | 16 NEW CITY | Unverified - | - |
| 20-07-420-004-0000 | 5339 S WOOD ST | Owned by City - | RS-3 | 16 NEW CITY | Unverified - | - |
| 20-20-103-014-0000 | 6327 S BISHOP ST | Owned by City - | RS-3 | 16 WEST ENGLEWOOD | Unverified - | - |
| 20-20-209-019-0000 20-19-107-038-0000 | 6449 S MAY ST 6346 S DAMEN AVE | Owned by City - Owned by City - | RS-3 RS-3 | 16 ENGLEWOOD 16 WEST ENGLEWOOD | Partially Verified - Unverified - | - |
| 20-19-107-038-0000 | 5129 S WINCHESTER AVE | Owned by City - | RS-3 | 16 NEW CITY | Unverified - | - |
| 20-07-425-001-0000 | 5401 S WINCHESTER AVE | Owned by City - | RS-3 | 16 NEW CITY | Unverified - | - |
| 20-17-230-024-0000 | 5840 S GREEN ST | Owned by City - | M1-1 | 16 ENGLEWOOD | Unverified - | |
| 20-17-426-003-0000 | 6207 S ABERDEEN ST | Owned by City - | RS-3 | 16 ENGLEWOOD | Unverified - | |
| 20-20-210-043-0000 | 6456 S CARPENTER ST | Owned by City - | RS-3 | 16 ENGLEWOOD | Unverified - | |
| 20-17-425-021-0000 | 6210 S ABERDEEN ST | Owned by City - | RS-3 | 16 ENGLEWOOD | Unverified - | |
| 20-17-402-026-0000 | 5953 S ABERDEEN ST | Owned by City - | RS-3 | 16 ENGLEWOOD | Unverified - | |
| 20-17-303-019-0000 20-07-410-037-0000 | 5918 S LOOMIS BLVD 5238 S HONORE ST | Owned by City - Owned by City - | RS-3 RS-3 | 16 WEST ENGLEWOOD 16 NEW CITY | Unverified - Unverified - | - |
| 20-20-202-039-0000 | 6321 S ABERDEEN ST | Owned by City - | RS-3 | 16 ENGLEWOOD | Unverified - | |
| 20-17-402-015-0000 | 5923 S ABERDEEN ST | Owned by City - | RS-3 | 16 ENGLEWOOD | Partially Verified - | _ |
| 20-19-207-009-0000 | 6341 S MARSHFIELD AVE | Owned by City - | RS-3 | 16 WEST ENGLEWOOD | Unverified - | |
| 20-17-417-010-0000 | 6119 S MAY ST | Owned by City - | RS-3 | 16 ENGLEWOOD | Unverified - | |
| 20-17-403-029-0000 | 5920 S MORGAN ST | Owned by City - | RS-3 | 16 ENGLEWOOD | Partially Verified - | - |
| 20-07-417-012-0000 | 5329 S WINCHESTER AVE | Owned by City - | RS-3 | 16 NEW CITY | Unverified - | |
| 20-20-202-011-0000 20-07-417-048-0000 | 6321 S ABERDEEN ST 5358 S WOLCOTT AVE | Owned by City - Owned by City - | RS-3 RS-3 | 16 ENGLEWOOD 16 NEW CITY | Unverified - Unverified - | - |
| 20-07-417-048-0000 | 5232 S WOLCOTT AVE | Owned by City - | RS-3 | 16 NEW CITY | Unverified - | |
| 20-20-203-010-0000 | 6323 S CARPENTER ST | Owned by City - | RS-3 | 16 ENGLEWOOD | Unverified - | - |
| 20-17-122-030-0000 | 5716 S ELIZABETH ST | Owned by City - | RS-3 | 16 WEST ENGLEWOOD | Unverified - | |
| | | | RS-3 | 16 ENGLEWOOD | Partially Verified - | - |
| 20-20-225-043-0000 | 1101 W MARQUETTE RD | Owned by City - | | | | |
| 20-17-400-028-0000 | 5959 S RACINE AVE | Owned by City - | RS-3 | 16 ENGLEWOOD | Partially Verified - | - |
| 20-17-400-028-0000 20-17-403-005-0000 | 5959 S RACINE AVE 1009 W 59TH ST | Owned by City - Owned by City - | B3-1 | 16 ENGLEWOOD | Unverified - | - - |
| 20-17-400-028-0000 20-17-403-005-0000 20-18-431-003-0000 | 5959 S RACINE AVE 1009 W 59TH ST 6207 S MARSHFIELD AVE | Owned by City - Owned by City - Owned by City - | B3-1 RS-3 | 16 ENGLEWOOD 16 WEST ENGLEWOOD | Unverified - Unverified - | - - - |
| 20-17-400-028-0000 20-17-403-005-0000 20-18-431-003-0000 20-17-304-005-0000 | 5959 S RACINE AVE 1009 W 59TH ST 6207 S MARSHFIELD AVE 1345 W 59TH ST | Owned by City - Owned by City - Owned by City - Owned by City - | B3-1 RS-3 RS-3 | 16 ENGLEWOOD 16 WEST ENGLEWOOD 16 WEST ENGLEWOOD | Unverified - Unverified - Partially Verified - | - - - - - |
| 20-17-400-028-0000 20-17-403-005-0000 20-18-431-003-0000 20-17-304-005-0000 20-17-301-004-0000 | 5959 S RACINE AVE 1009 W 59TH ST 6207 S MARSHFIELD AVE 1345 W 59TH ST 1517 W 59TH ST | Owned by City - | B3-1 RS-3 RS-3 B3-1 | 16 ENGLEWOOD 16 WEST ENGLEWOOD 16 WEST ENGLEWOOD 16 WEST ENGLEWOOD | Unverified - Unverified - Partially Verified - Partially Verified - | |
| 20-17-400-028-0000 20-17-403-005-0000 20-18-431-003-0000 20-17-304-005-0000 | 5959 S RACINE AVE 1009 W 59TH ST 6207 S MARSHFIELD AVE 1345 W 59TH ST | Owned by City - Owned by City - Owned by City - Owned by City - | B3-1 RS-3 RS-3 | 16 ENGLEWOOD 16 WEST ENGLEWOOD 16 WEST ENGLEWOOD | Unverified - Unverified - Partially Verified - | |
| 20-17-400-028-0000 20-17-403-005-0000 20-18-431-003-0000 20-17-304-005-0000 20-17-301-004-0000 20-19-316-042-0000 | 5959 S RACINE AVE 1009 W 59TH ST 6207 S MARSHFIELD AVE 1345 W 59TH ST 1517 W 59TH ST 2006 W 68TH PL | Owned by City - | B3-1 RS-3 RS-3 B3-1 RS-2 | 16 ENGLEWOOD 16 WEST ENGLEWOOD 16 WEST ENGLEWOOD 16 WEST ENGLEWOOD 16 WEST ENGLEWOOD | Unverified - Unverified - Partially Verified - Partially Verified - Unverified - | |
| 20-17-400-028-0000 20-17-403-005-0000 20-17-403-005-0000 20-17-304-005-0000 20-17-301-004-0000 20-19-316-042-0000 20-17-226-027-0000 20-19-207-004-0000 20-20-408-026-0000 | 5959 S RACINE AVE 1009 W 59TH ST 6207 S MARSHFIELD AVE 1345 W 59TH ST 1517 W 59TH ST 2006 W 68TH PL 5832 S CARPENTER ST 6321 S MARSHFIELD AVE 6816 S MAY ST | Owned by City | B3-1 RS-3 RS-3 B3-1 RS-2 RS-3 RS-3 | 16 ENGLEWOOD 16 WEST ENGLEWOOD 16 WEST ENGLEWOOD 16 WEST ENGLEWOOD 16 ENGLEWOOD 16 ENGLEWOOD 16 ENGLEWOOD 16 ENGLEWOOD 16 ENGLEWOOD | Unverified - Unverified - Partially Verified - Purverified - Unverified - Unverified - Unverified - Partially Verified - Partially Verified - | |
| 20-17-400-028-0000 20-17-403-005-0000 20-18-431-003-0000 20-17-304-005-0000 20-17-301-004-0000 20-17-26-042-0000 20-17-26-027-0000 20-19-207-004-0000 20-12-004-0000 20-17-211-012-0000 | 5959 S RACINE AVE 1009 W 59TH ST 6207 S MARSHFIELD AVE 1345 W 59TH ST 1517 W 59TH ST 2006 W 68TH PL 5832 S CARPENTER ST 6321 S MARSHFIELD AVE 6816 S MAY ST 5631 S CARPENTER ST | Owned by City | B3-1 RS-3 RS-3 B3-1 RS-2 RS-3 RS-3 RS-3 | 16 ENGLEWOOD 16 WEST ENGLEWOOD 16 WEST ENGLEWOOD 16 WEST ENGLEWOOD 16 WEST ENGLEWOOD 16 ENGLEWOOD 16 ENGLEWOOD 16 ENGLEWOOD 16 ENGLEWOOD 16 ENGLEWOOD | Unverified Unverified - Partially Verified - Partially Verified - Unverified - Unverified - Unverified - Partially Verified - Unverified - Unverified - | |
| 20-17-400-028-0000 20-17-403-005-0000 20-18-431-003-0000 20-17-304-005-0000 20-17-301-004-0000 20-19-316-042-0000 20-19-207-004-0000 20-20-408-026-0000 20-17-216-1012-0000 20-17-417-012-0000 | 5959 S RACINE AVE 1009 W 59TH ST 6207 S MARSHFIELD AVE 1345 W 59TH ST 1517 W 59TH ST 2006 W 68TH PL 5832 S CARPENTER ST 6321 S MARSHFIELD AVE 6816 S MAY ST 6311 S CARPENTER ST 6119 S MAY ST | Owned by City | B3-1 RS-3 RS-3 B3-1 RS-2 RS-3 RS-3 RS-3 RS-3 | 16 ENGLEWOOD 16 WEST ENGLEWOOD 16 WEST ENGLEWOOD 16 WEST ENGLEWOOD 16 WEST ENGLEWOOD 16 ENGLEWOOD | Unverified - Unverified - Partially Verified - Unverified - Unverified - Unverified - Partially Verified - Partially Verified - Unverified - Unverified - Unverified - Unverified - | |
| 20-17-400-028-0000 20-17-403-005-0000 20-17-403-005-0000 20-17-304-005-0000 20-17-301-004-0000 20-17-216-042-0000 20-17-226-027-0000 20-17-211-012-0000 20-17-211-012-0000 20-17-308-001-0000 | 5959 S RACINE AVE 1009 W 59TH ST 6207 S MARSHFIELD AVE 1345 W 59TH ST 1517 W 59TH ST 2006 W 68TH PL 5832 S CARPENTER ST 6321 S MARSHFIELD AVE 6816 S MAY ST 5631 S CARPENTER ST 6149 S MAY ST 6001 S ASHLAND AVE | Owned by City | B3-1 RS-3 RS-3 B3-1 RS-2 RS-3 RS-3 RS-3 RS-3 RS-3 C1-2 | 16 ENGLEWOOD 16 WEST ENGLEWOOD 16 WEST ENGLEWOOD 16 WEST ENGLEWOOD 16 ENGLEWOOD | Unverified - Partially Verified - Partially Verified - Unverified - Unverified - Unverified - Partially Verified - Unverified - | |
| 20-17-400-028-0000 20-17-403-005-0000 20-18-431-003-0000 20-17-304-005-0000 20-17-301-004-0000 20-17-26-042-0000 20-17-26-027-004-0000 20-17-211-012-0000 20-17-417-022-0000 20-17-308-001-0000 20-17-308-001-0000 | 5959 S RACINE AVE 1009 W 59TH ST 6207 S MARSHFIELD AVE 1345 W 59TH ST 1517 W 59TH ST 2006 W 68TH PL 5832 S CARPENTER ST 6321 S MARSHFIELD AVE 6816 S MAY ST 5631 S CARPENTER ST 6149 S MAY ST 6101 S ASHLAND AVE 1152 W 61ST ST | Owned by City | B3-1 RS-3 RS-3 B3-1 RS-2 RS-3 RS-3 RS-3 RS-3 | 16 ENGLEWOOD 16 WEST ENGLEWOOD 16 WEST ENGLEWOOD 16 WEST ENGLEWOOD 16 WEST ENGLEWOOD 16 WEST ENGLEWOOD 16 WEST ENGLEWOOD 16 WEST ENGLEWOOD | Unverified - Partially Verified - Partially Verified - Unverified - | |
| 20-17-400-028-0000 20-17-403-005-0000 20-17-403-005-0000 20-17-304-005-0000 20-17-301-004-0000 20-17-216-042-0000 20-17-226-027-0000 20-17-211-012-0000 20-17-211-012-0000 20-17-308-001-0000 | 5959 S RACINE AVE 1009 W 59TH ST 6207 S MARSHFIELD AVE 1345 W 59TH ST 1517 W 59TH ST 2006 W 68TH PL 5832 S CARPENTER ST 6321 S MARSHFIELD AVE 6816 S MAY ST 5631 S CARPENTER ST 6149 S MAY ST 6001 S ASHLAND AVE | Owned by City | B3-1 RS-3 RS-3 B3-1 RS-2 RS-3 RS-3 RS-3 RS-3 RS-3 RS-3 RS-3 | 16 ENGLEWOOD 16 WEST ENGLEWOOD 16 WEST ENGLEWOOD 16 WEST ENGLEWOOD 16 ENGLEWOOD | Unverified - Partially Verified - Partially Verified - Unverified - Unverified - Unverified - Partially Verified - Unverified - | |
| 20-17-400-028-0000 20-17-403-005-0000 20-18-431-003-0000 20-17-304-005-0000 20-17-301-004-0000 20-19-316-042-0000 20-19-207-004-0000 20-20-408-026-0000 20-17-211-012-0000 20-17-308-001-0000 20-17-417-022-0000 20-17-308-001-00000 20-17-409-026-00000 20-17-409-026-00000 | 5959 S RACINE AVE 1009 W 59TH ST 6207 S MARSHFIELD AVE 1345 W 59TH ST 1517 W 59TH ST 2006 W 68TH PL 5832 S CARPENTER ST 6321 S MARSHFIELD AVE 6816 S MAY ST 6315 C CARPENTER ST 6149 S MAY ST 6001 S ASHLAND AVE 1152 W 6157 ST 6018 S ABERDEEN ST | Owned by City | B3-1 RS-3 RS-3 B3-1 RS-2 RS-3 RS-3 RS-3 RS-3 RS-3 RS-3 RS-3 RS-3 | 16 ENGLEWOOD 16 WEST ENGLEWOOD 16 WEST ENGLEWOOD 16 WEST ENGLEWOOD 16 WEST ENGLEWOOD 16 ENGLEWOOD | Unverified - Partially Verified - Partially Verified - Unverified - Un | |
| 20-17-400-028-0000 20-17-403-005-0000 20-18-431-003-0000 20-17-304-005-0000 20-17-301-004-0000 20-19-316-042-0000 20-19-207-004-0000 20-20-408-026-0000 20-17-211-012-0000 20-17-417-022-0000 20-17-417-022-0000 20-17-419-0000 20-17-409-0000 20-17-409-0000 20-17-409-0000 20-17-409-0000 20-17-409-0000 20-17-409-0000 20-17-100-011-0000 | 5959 S RACINE AVE 1009 W 59TH ST 6207 S MARSHFIELD AVE 1345 W 59TH ST 1517 W 59TH ST 1517 W 59TH ST 2006 W 68TH PL 5832 S CARPENTER ST 6321 S MARSHFIELD AVE 6816 S MAY ST 5631 S CARPENTER ST 6149 S MAY ST 6001 S ASHLAND AVE 1152 W 615T ST 6018 S ABERDEEN ST 6435 S HOYNE AVE 5121 S JUSTINE ST 5539 S ASHLAND AVE | Owned by City | B3-1 R5-3 R5-3 B3-1 R5-2 R5-3 R5-3 R5-3 R5-3 R5-3 R5-3 R5-3 R5-3 | 16 ENGLEWOOD 16 WEST ENGLEWOOD 16 WEST ENGLEWOOD 16 WEST ENGLEWOOD 16 WEST ENGLEWOOD 16 NEW CITY 16 WEST ENGLEWOOD | Unverified - Partially Verified - Partially Verified - Unverified - Partially Verified - Partia | |
| 20-17-400-028-0000 20-17-403-005-0000 20-18-431-003-0000 20-17-304-005-0000 20-17-301-004-0000 20-17-301-004-0000 20-19-316-042-0000 20-19-207-004-0000 20-19-207-004-0000 20-17-211-012-0000 20-17-417-022-0000 20-17-408-026-0000 20-17-408-0000 20-17-408-0000 20-17-11-012-0000 20-17-1012-0000 20-17-1012-0000 20-17-1012-0000 20-17-1012-0000 20-17-1012-0000 20-17-1012-0000 20-17-1013-013-0000 20-08-301-014-0000 20-19-113-013-0000 20-19-113-013-0000 20-19-113-013-0000 | 5959 S RACINE AVE 1009 W 59TH ST 6207 S MARSHFIELD AVE 1345 W 59TH ST 1517 W 59TH ST 1517 W 59TH ST 2006 W 68TH PL 5832 S CARPENTER ST 6321 S MARSHFIELD AVE 6816 S MAY ST 5631 S CARPENTER ST 6149 S MAY ST 6001 S ASHLAND AVE 1152 W 61ST ST 6018 S ABERDEEN ST 6435 S HOYNE AVE 5121 S JUSTINE ST 5539 S ASHLAND AVE 6608 S DAMEN AVE | Owned by City | B3-1 RS-3 RS-3 B3-1 RS-2 RS-3 RS-3 RS-3 RS-3 C1-2 RS-3 RS-3 RS-3 RS-3 RS-3 RS-3 | 16 ENGLEWOOD 16 WEST ENGLEWOOD 16 WEST ENGLEWOOD 16 WEST ENGLEWOOD 16 WEST ENGLEWOOD 16 WEST ENGLEWOOD 16 WEST ENGLEWOOD 16 WEST ENGLEWOOD 16 ENGLEWOOD 16 ENGLEWOOD 16 ENGLEWOOD 16 ENGLEWOOD 16 WEST ENGLEWOOD | Unverified - Partially Verified - Partially Verified - Unverified - | |
| 20-17-400-028-0000 20-17-403-005-0000 20-18-431-003-0000 20-17-304-005-0000 20-17-301-004-0000 20-17-301-004-0000 20-17-226-027-0000 20-19-207-004-0000 20-17-211-012-0000 20-17-417-022-0000 20-17-408-001-0000 20-17-408-010-0000 20-17-408-010-0000 20-17-100-011-0000 20-17-100-011-0000 20-17-100-011-0000 20-17-100-011-0000 20-19-113-012-05-0000 20-19-113-012-05-0000 20-19-12-025-0000 20-19-12-025-0000 | 5959 S RACINE AVE 1009 W 59TH ST 6207 S MARSHFIELD AVE 1345 W 59TH ST 1517 W 59TH ST 1517 W 59TH ST 2006 W 68TH PL 5832 S CARPENTER ST 6321 S MARSHFIELD AVE 6816 S MAY ST 5631 S CARPENTER ST 6149 S MAY ST 6001 S ASHLAND AVE 1152 W 61ST ST 6018 S ABRODEN ST 6435 S HOYNE AVE 5121 S JUSTINE ST 5539 S ASHLAND AVE 5302 S ASHLAND AVE | Owned by City | B3-1 R5-3 B3-1 R5-2 R5-3 R5-3 R5-3 R5-3 C1-2 R5-3 R5-3 R5-3 R5-3 R5-3 R5-3 R5-3 R5-3 | 16 ENGLEWOOD 16 WEST ENGLEWOOD 16 WEST ENGLEWOOD 16 ENGLEWOOD 16 ENGLEWOOD 16 ENGLEWOOD 16 WEST ENGLEWOOD 16 WEST ERGLEWOOD 16 NEW CITY 16 WEST ENGLEWOOD 16 MEST ENGLEWOOD 16 NEST ENGLEWOOD 16 NEST ENGLEWOOD 16 NEST ENGLEWOOD 16 NEST ENGLEWOOD 16 MEST ENGLEWOOD 16 WEST ENGLEWOOD 16 NEST ENGLEWOOD | Unverified - Partially Verified - Partially Verified - Unverified - Un | |
| 20-17-400-028-0000 20-17-403-005-0000 20-17-403-005-0000 20-17-304-005-0000 20-17-301-004-0000 20-19-316-042-0000 20-19-316-042-0000 20-19-207-004-0000 20-19-207-004-0000 20-17-211-012-0000 20-17-410-702-0000 20-17-408-0000 20-17-408-0000 20-19-113-013-0000 20-19-113-013-0000 20-19-113-013-0000 20-19-113-013-0000 20-19-113-013-0000 20-19-129-025-0000 20-17-423-026-0000 20-17-222-023-0000 | 5959 S RACINE AVE 1009 W 59TH ST 1345 W 59TH ST 1517 W 59TH ST 2006 W 68TH PL 5832 S CARPENTER ST 6321 S MARSHFIELD AVE 6816 S MAY ST 5631 S CARPENTER ST 6315 S CARPENTER ST 6315 S CARPENTER ST 6319 S MAY ST 6001 S ASHLAND AVE 1152 W 61ST ST 60018 S ABENDEEN ST 6435 S HOYNE AVE 5121 S JUSTINE ST 5539 S ASHLAND AVE 6508 S DAMEN AVE 6502 S ASHLAND AVE 6503 S ASHLAND AVE | Owned by City | B3-1 R5-3 B3-1 R5-2 R5-3 R5-3 R5-3 R5-3 R5-3 R5-3 R5-3 R5-3 | 16 ENGLEWOOD 16 WEST ENGLEWOOD 16 WEST ENGLEWOOD 16 WEST ENGLEWOOD 16 NEW CITY 16 WEST ENGLEWOOD 16 NEW CITY 16 ENGLEWOOD 16 NEW CITY 16 ENGLEWOOD | Unverified - Partially Verified - Partially Verified - Unverified - Un | |
| 20-17-400-028-0000 20-17-403-005-0000 20-17-403-005-0000 20-17-304-005-0000 20-17-304-005-0000 20-17-304-0000 20-17-226-027-0000 20-17-226-027-0000 20-17-211-012-0000 20-17-211-012-0000 20-17-417-022-0000 20-17-408-026-0000 20-17-408-0000 20-17-408-0000 20-17-409-026-0000 20-17-100-011-0000 20-17-100-011-0000 20-17-100-011-0000 20-17-212-022-0000 20-17-212-022-0000 20-17-212-022-0000 20-17-212-022-0000 20-17-212-022-0000 20-17-212-022-0000 20-17-222-023-0000 20-20-410-041-0000 | 5959 S RACINE AVE 1009 W 59TH ST 6207 S MARSHFIELD AVE 1345 W 59TH ST 1517 W 59TH ST 1517 W 59TH ST 2006 W 68TH PL 5832 S CARPENTER ST 6321 S MARSHFIELD AVE 6816 S MAY ST 5631 S CARPENTER ST 6149 S MAY ST 6001 S ASHLAND AVE 1152 W 61ST ST 6018 S ABERDEEN ST 6435 S HOYNE AVE 5121 S JUSTINE ST 5539 S ASHLAND AVE 5302 S ASHLAND AVE | Owned by City | B3-1 RS-3 B3-1 RS-2 RS-3 RS-3 RS-3 RS-3 RS-3 RS-3 RS-3 RS-3 | 16 ENGLEWOOD 16 WEST ENGLEWOOD 16 WEST ENGLEWOOD 16 NEW CITY 16 ENGLEWOOD 16 NEW CITY 16 ENGLEWOOD 16 ENGLEWOOD 16 ENGLEWOOD 16 ENGLEWOOD 16 ENGLEWOOD | Unverified - Partially Verified - Partially Verified - Unverified - Un | |
| 20-17-400-028-0000 20-17-403-005-0000 20-18-431-003-0000 20-17-304-005-0000 20-17-301-004-0000 20-17-301-004-0000 20-17-226-027-0000 20-19-207-004-0000 20-17-211-012-0000 20-17-417-022-0000 20-17-417-022-0000 20-17-408-001-0000 20-17-408-01-0000 20-17-408-01-0000 20-17-408-01-0000 20-17-100-011-0000 20-17-100-011-0000 20-17-122-023-0000 20-17-222-023-0000 20-17-222-023-0000 20-10-11-0000 20-19-1129-014-0000 20-19-129-014-0000 | 5959 S RACINE AVE 1009 W 59TH ST 1345 W 59TH ST 1517 W 59TH ST 2006 W 68TH PL 5832 S CARPENTER ST 6321 S MARSHFIELD AVE 6816 S MAY ST 5631 S CARPENTER ST 6315 S CARPENTER ST 6315 S CARPENTER ST 6319 S MAY ST 6001 S ASHLAND AVE 1152 W 61ST ST 60018 S ABENDEEN ST 6435 S HOYNE AVE 5121 S JUSTINE ST 5539 S ASHLAND AVE 6508 S DAMEN AVE 6502 S ASHLAND AVE 6503 S ASHLAND AVE | Owned by City | B3-1 R5-3 B3-1 R5-2 R5-3 R5-3 R5-3 R5-3 R5-3 R5-3 R5-3 R5-3 | 16 ENGLEWOOD 16 WEST ENGLEWOOD 16 WEST ENGLEWOOD 16 WEST ENGLEWOOD 16 NEW CITY 16 WEST ENGLEWOOD 16 NEW CITY 16 ENGLEWOOD 16 NEW CITY 16 ENGLEWOOD | Unverified - Partially Verified - Partially Verified - Unverified - Un | |
| 20-17-400-028-0000 20-17-403-005-0000 20-17-403-005-0000 20-17-304-005-0000 20-17-304-005-0000 20-17-304-0000 20-17-226-027-0000 20-17-226-027-0000 20-17-211-012-0000 20-17-211-012-0000 20-17-417-022-0000 20-17-408-026-0000 20-17-408-0000 20-17-408-0000 20-17-409-026-0000 20-17-100-011-0000 20-17-100-011-0000 20-17-100-011-0000 20-17-212-022-0000 20-17-212-022-0000 20-17-212-022-0000 20-17-212-022-0000 20-17-212-022-0000 20-17-212-022-0000 20-17-222-023-0000 20-20-410-041-0000 | 5959 S RACINE AVE 1009 W 59TH ST 6207 S MARSHFIELD AVE 1345 W 59TH ST 1517 W 59TH ST 1517 W 59TH ST 2006 W 68TH PL 5832 S CARPENTER ST 6321 S MARSHFIELD AVE 6816 S MAY ST 5631 S CARPENTER ST 6149 S MAY ST 6001 S ASHLAND AVE 1152 W 61ST ST 6018 S ABRODEN ST 643S H ORYNE AVE 5121 S JUSTINE ST 5539 S ASHLAND AVE 5302 S ASHLAND AVE 5302 S ASHLAND AVE 5314 S GREEN ST 1036 W 69TH ST 6638 S DAMEN AVE 5714 S GREEN ST | Owned by City | B3-1 RS-3 B3-1 RS-2 RS-3 RS-3 RS-3 RS-3 RS-3 RS-3 RS-3 RS-3 | 16 ENGLEWOOD 16 WEST ENGLEWOOD 16 ENGLEWOOD 16 ENGLEWOOD 16 ENGLEWOOD 16 ENGLEWOOD 16 ENGLEWOOD 16 WEST ENGLEWOOD 16 WEST ENGLEWOOD 16 ENGLEWOOD 16 ENGLEWOOD 16 WEST ENGLEWOOD 16 WEST ENGLEWOOD 16 NEST ENGLEWOOD 16 NEST ENGLEWOOD 16 NEST ENGLEWOOD 16 WEST ENGLEWOOD 16 NEST ENGLEWOOD 16 NEST ENGLEWOOD 16 NEST ENGLEWOOD 16 NEST ENGLEWOOD 16 ENGLEWOOD 16 ENGLEWOOD 16 ENGLEWOOD 16 ENGLEWOOD 16 WEST ENGLEWOOD 16 WEST ENGLEWOOD | Unverified - Partially Verified - Partially Verified - Unverified - Un | |
| 20-17-400-028-0000 20-17-403-005-0000 20-18-431-003-0000 20-17-304-005-0000 20-17-301-004-0000 20-17-301-004-0000 20-17-226-027-0000 20-19-207-004-0000 20-17-226-027-0000 20-17-417-022-0000 20-17-417-022-0000 20-17-408-001-0000 20-17-408-01-0000 20-17-408-01-0000 20-17-100-011-0000 20-17-100-011-0000 20-17-222-023-0000 20-17-222-023-0000 20-17-212-014-0000 20-17-121-001-0000 20-17-11-001-0000 20-17-11-001-0000 20-17-11-001-0000 20-17-11-001-0000 20-17-11-001-0000 | 5959 S RACINE AVE 1009 W 59TH ST 1517 W 59TH ST 1517 W 59TH ST 2006 W 68TH PI 5832 S CARPENTER ST 6321 S MARSHFIELD AVE 6816 S MAY ST 5631 S CARPENTER ST 6631 S CARPENTER ST 6631 S CARPENTER ST 66149 S MAY ST 6001 S ASHLAND AVE 1152 W 61ST ST 60018 S ABENDEEN ST 6435 S HOYNE AVE 5121 S JUSTINE ST 5539 S ASHLAND AVE 6508 S DAMEN AVE 5714 S GREEN ST 1036 W 69TH ST 1036 W 69TH ST 1036 W 69TH ST 1036 W 69TH ST 1036 S GREEN ST 1036 W 69TH ST 1036 S SEELEY AVE 6001 S CARPENTER ST | Owned by City | B3-1 RS-3 B3-1 RS-2 RS-3 RS-3 RS-3 RS-3 RS-3 RS-3 RS-3 RS-3 | 16 ENGLEWOOD 16 WEST ENGLEWOOD 16 WEST ENGLEWOOD 16 WEST ENGLEWOOD 16 NEW CITY 16 WEST ENGLEWOOD 16 NEW CITY 16 ENGLEWOOD 16 WEST ENGLEWOOD 16 ENGLEWOOD 16 ENGLEWOOD | Unverified - Partially Verified - Partially Verified - Unverified - Un | |
| 20-17-400-028-0000 20-17-403-005-0000 20-17-403-005-0000 20-17-304-005-0000 20-17-304-005-0000 20-17-304-005-0000 20-17-226-027-0000 20-17-226-027-0000 20-17-211-012-0000 20-17-211-012-0000 20-17-408-0000 20-17-408-0000 20-17-408-0000 20-17-408-0000 20-17-408-0000 20-19-113-013-0000 20-08-301-014-0000 20-19-129-015-0000 20-19-129-015-0000 20-19-129-015-0000 20-19-129-015-0000 20-19-129-015-0000 20-19-129-015-0000 20-19-129-015-0000 20-19-129-015-0000 20-19-129-015-0000 20-17-105-0000 20-17-105-0000 20-17-115-00000 20-17-115-00000 20-17-115-00000 20-17-115-00000 20-17-112-019-0000 20-17-129-010000 20-17-129-0000 | 5959 S RACINE AVE 1009 W 59TH ST 16207 S MARSHFIELD AVE 1345 W 59TH ST 1517 W 59TH ST 1517 W 59TH ST 2006 W 68TH PL 5832 S CARPENTER ST 6321 S MARSHFIELD AVE 6816 S MAY ST 6631 S CARPENTER ST 6431 S CARPENTER ST 6434 S MAY ST 6001 S ASHLAND AVE 1152 W 61ST ST 6018 S ABENDEN ST 6435 S HOYNE AVE 5121 S JUSTINE ST 5392 S ASHLAND AVE 5302 S ASHLAND AVE 5302 S ASHLAND AVE 6608 S DAMEN AVE 5302 S GREEN ST 1036 W 69TH ST 6635 S SEELEY AVE 6601 S CARPENTER ST 6729 S RACINE AVE 5749 S THROOP ST 6632 S JATINE AVE 5749 S THROOP ST | Owned by City | B3-1 RS-3 B3-1 RS-2 RS-3 RS-3 RS-3 RS-3 RS-3 RS-3 RS-3 RS-3 | 16 ENGLEWOOD 16 WEST ENGLEWOOD 16 MEST ENGLEWOOD 16 NEW CITY 16 WEST ENGLEWOOD 16 NEW CITY 16 ENGLEWOOD 16 WEST ENGLEWOOD 16 WEST ENGLEWOOD 16 WEST ENGLEWOOD 16 WEST ENGLEWOOD | Unverified - Partially Verified - Partially Verified - Unverified - Un | |
| 20-17-400-028-0000 20-17-403-005-0000 20-18-431-003-0000 20-17-304-005-0000 20-17-301-004-0000 20-17-301-004-0000 20-17-226-027-0000 20-17-226-027-0000 20-17-211-012-0000 20-17-411-012-0000 20-17-417-022-0000 20-17-408-026-0000 20-17-408-026-0000 20-17-1308-001-0000 20-17-1308-001-0000 20-17-100-011-0000 20-19-113-013-0000 20-08-301-014-0000 20-17-100-011-0000 20-17-122-023-0000 20-07-423-026-0000 20-17-122-019-0000 20-17-122-019-0000 20-17-122-019-0000 20-17-122-019-0000 20-17-122-019-0000 20-17-122-019-0000 20-17-1308-032-0000 20-17-1308-032-0000 20-17-1308-032-0000 | 5959 S RACINE AVE 1009 W 59TH ST 6207 S MARSHFIELD AVE 1345 W 59TH ST 1517 W 59TH ST 1517 W 59TH ST 2006 W 68TH PL 5832 S CARPENTER ST 6321 S MARSHFIELD AVE 6816 S MAY ST 5631 S CARPENTER ST 6149 S MAY ST 6001 S ASHLAND AVE 1152 W 61ST ST 6018 S ABERDEEN ST 6435 S HOYNE AVE 5121 S JUSTINE ST 5393 S ASHLAND AVE 5121 S JUSTINE ST 5302 S ASHLAND AVE 5103 S ASHLAND AVE 5103 S ASHLAND AVE 5103 S ASHLAND AVE 5103 S ASHLAND AVE 5104 S GREEN ST 1036 W 69TH ST 6635 S SEELEY AVE 6601 S CARPENTER ST 6729 S RACINE AVE 5749 S THROOP ST 6032 S JUSTINE ST 6838 S JUSTINE ST | Owned by City | B3-1 RS-3 B3-1 RS-2 RS-3 RS-3 RS-3 RS-3 RS-3 RS-3 RS-3 RS-3 | 16 ENGLEWOOD 16 WEST ENGLEWOOD 16 NEW CITY 16 WEST ENGLEWOOD 16 NEW CITY 16 ENGLEWOOD 16 NEW CITY 16 ENGLEWOOD 16 NEW CITY 16 ENGLEWOOD 16 WEST ENGLEWOOD 16 ENGLEWOOD 16 WEST ENGLEWOOD 16 ENGLEWOOD 16 WEST ENGLEWOOD | Unverified - Partially Verified - Partially Verified - Unverified - Un | |
| 20-17-400-028-0000 20-17-403-005-0000 20-18-431-003-0000 20-17-304-005-0000 20-17-301-004-0000 20-17-301-004-0000 20-17-226-027-0000 20-19-207-004-0000 20-17-226-027-0000 20-17-417-022-0000 20-17-417-022-0000 20-17-408-001-0000 20-17-408-01-0000 20-17-408-01-0000 20-17-408-01-0000 20-17-100-011-0000 20-17-100-011-0000 20-17-222-023-0000 20-07-423-026-0000 20-17-222-023-0000 20-17-100-011-0000 20-17-100-011-0000 20-17-100-010-0000 20-17-100-010-0000 20-17-100-010-0000 20-17-100-010-0000 20-17-100-010-0000 20-17-100-010-0000 20-17-100-010-0000 20-17-122-019-0000 20-17-122-019-0000 20-17-122-019-0000 20-17-122-038-030-00000 20-17-122-038-030-00000 20-17-122-6031-0000 | 5959 S RACINE AVE 1009 W 59TH ST 6207 S MARSHFIELD AVE 1345 W 59TH ST 1517 W 59TH ST 1517 W 59TH ST 15206 W 68TH PL 5832 S CARPENTER ST 6321 S MARSHFIELD AVE 6816 S MAY ST 5631 S CARPENTER ST 6149 S MAY ST 6001 S ASHLAND AVE 1152 W 61ST ST 6018 S ABERDEEN ST 6435 S HOYNE AVE 5121 S JUSTINE ST 5539 S ASHLAND AVE 5302 S ASHLAND AVE 5302 S ASHLAND AVE 6088 S DAMEN AVE 5302 S ASHLAND AVE 6088 S DAMEN AVE 5714 S GREEN ST 1036 W 69TH ST 6635 S SEELEY AVE 6001 S CARPENTER ST 6729 S RACINE AVE 5749 S THROOP ST 6032 S JUSTINE ST 6838 S JUSTINE ST 5838 S JUSTINE ST 5838 S JUSTINE ST | Owned by City | B3-1 RS-3 B3-1 RS-2 RS-3 RS-3 RS-3 RS-3 RS-3 RS-3 RS-3 RS-3 | 16 ENGLEWOOD 16 WEST ENGLEWOOD 16 WEST ENGLEWOOD 16 WEST ENGLEWOOD 16 ENGLEWOOD 16 WEST ENGLEWOOD 16 WEST ENGLEWOOD 16 NEW CITY 16 WEST ENGLEWOOD 16 NEW CITY 16 ENGLEWOOD 16 WEST ENGLEWOOD 16 ENGLEWOOD | Unverified - Partially Verified - Partially Verified - Unverified - Un | |
| 20-17-400-028-0000 20-17-403-005-0000 20-17-403-005-0000 20-17-304-005-0000 20-17-304-005-0000 20-17-304-005-0000 20-17-226-027-0000 20-17-226-027-0000 20-17-211-012-0000 20-17-211-012-0000 20-17-408-0000 20-17-408-0000 20-17-408-0000 20-17-408-0000 20-17-408-0000 20-17-408-0000 20-19-113-013-0000 20-08-301-014-0000 20-19-129-015-0000 20-17-109-0000 20-17-109-0000 20-17-109-0000 20-17-109-0000 20-17-109-0000 20-17-109-0000 20-17-109-0000 20-17-109-0000 20-17-109-0000 20-17-109-0000 20-17-122-013-0000 20-17-122-013-0000 20-17-122-013-0000 20-17-122-013-0000 20-17-122-013-0000 20-17-122-013-0000 20-17-122-013-0000 20-17-122-013-0000 20-17-122-013-0000 20-17-122-013-0000 20-17-122-013-0000 20-17-122-013-0000 20-17-225-027-0000 | 5959 S RACINE AVE 1009 W 59TH ST 1517 W 59TH ST 1517 W 59TH ST 2006 W 68TH PI 5832 S CARPENTER ST 6321 S MARSHFIELD AVE 6816 S MAY ST 6321 S MARSHFIELD AVE 6816 S MAY ST 6001 S ASHLAND AVE 1152 W 61ST ST 6001 S ASHLAND AVE 1152 W 61ST ST 6018 S ABENDEN ST 6435 S HOYNE AVE 5121 S JUSTINE ST 5392 S ASHLAND AVE 5121 S JUSTINE ST 5302 S ASHLAND AVE 6608 S DAMEN AVE 5302 S ASHLAND AVE 5302 S ASHLAND AVE 5302 S ASHLAND AVE 5714 S GREEN ST 1036 W 69TH ST 6635 S SEELEY AVE 6001 S CARPENTER ST 6729 S RACINE AVE 5749 S THROOP ST 6632 S JUSTINE ST 6838 S JUSTINE ST | Owned by City | B3-1 RS-3 B3-1 RS-2 RS-3 RS-3 RS-3 RS-3 RS-3 RS-3 RS-3 RS-3 | 16 ENGLEWOOD 16 WEST ENGLEWOOD 16 NEW CITY 16 WEST ENGLEWOOD 16 NEW CITY 16 ENGLEWOOD 16 NEW CITY 16 ENGLEWOOD 16 NEW CITY 16 ENGLEWOOD 16 WEST ENGLEWOOD 16 ENGLEWOOD 16 WEST ENGLEWOOD 16 ENGLEWOOD 16 WEST ENGLEWOOD | Unverified - Partially Verified - Partially Verified - Unverified - Partially Verified | |
| 20-17-400-028-0000 20-17-403-005-0000 20-18-431-003-0000 20-17-304-005-0000 20-17-301-004-0000 20-17-301-004-0000 20-17-226-027-0000 20-19-207-004-0000 20-17-226-027-0000 20-17-417-022-0000 20-17-417-022-0000 20-17-408-001-0000 20-17-408-01-0000 20-17-408-01-0000 20-17-408-01-0000 20-17-100-011-0000 20-17-100-011-0000 20-17-222-023-0000 20-07-423-026-0000 20-17-222-023-0000 20-17-100-011-0000 20-17-100-011-0000 20-17-100-010-0000 20-17-100-010-0000 20-17-100-010-0000 20-17-100-010-0000 20-17-100-010-0000 20-17-100-010-0000 20-17-100-010-0000 20-17-122-019-0000 20-17-122-019-0000 20-17-122-019-0000 20-17-122-038-030-00000 20-17-122-038-030-00000 20-17-122-6031-0000 | 5959 S RACINE AVE 1009 W 59TH ST 6207 S MARSHFIELD AVE 1345 W 59TH ST 1517 W 59TH ST 1517 W 59TH ST 15206 W 68TH PL 5832 S CARPENTER ST 6321 S MARSHFIELD AVE 6816 S MAY ST 5631 S CARPENTER ST 6149 S MAY ST 6001 S ASHLAND AVE 1152 W 61ST ST 6018 S ABERDEEN ST 6435 S HOYNE AVE 5121 S JUSTINE ST 5539 S ASHLAND AVE 5302 S ASHLAND AVE 5302 S ASHLAND AVE 6088 S DAMEN AVE 5302 S ASHLAND AVE 6088 S DAMEN AVE 5714 S GREEN ST 1036 W 69TH ST 6635 S SEELEY AVE 6001 S CARPENTER ST 6729 S RACINE AVE 5749 S THROOP ST 6032 S JUSTINE ST 6838 S JUSTINE ST 5838 S JUSTINE ST 5838 S JUSTINE ST | Owned by City | B3-1 RS-3 RS-3 RS-3 RS-3 RS-3 RS-3 RS-3 RS-3 | 16 ENGLEWOOD 16 WEST ENGLEWOOD 16 WEST ENGLEWOOD 16 WEST ENGLEWOOD 16 WEST ENGLEWOOD 16 WEST ENGLEWOOD 16 WEST ENGLEWOOD 16 ENGLEWOOD 16 WEST ENGLEWOOD 16 ENGLEWOOD | Unverified - Partially Verified - Partially Verified - Unverified - Un | |
| 20-17-400-028-0000 20-17-403-005-0000 20-18-431-003-0000 20-17-304-005-0000 20-17-304-005-0000 20-17-301-004-0000 20-17-216-027-0000 20-17-226-027-0000 20-17-211-012-0000 20-17-411-012-0000 20-17-417-022-0000 20-17-408-026-0000 20-17-408-026-0000 20-17-409-026-0000 20-17-409-026-0000 20-17-100-011-0000 20-19-113-013-0000 20-08-301-014-0000 20-17-100-011-0000 20-17-122-012-0000 20-17-122-012-0000 20-17-122-012-0000 20-17-122-012-0000 20-17-122-012-0000 20-17-122-012-0000 20-17-122-013-0000 20-17-122-013-0000 20-17-122-013-0000 20-17-226-031-0000 20-17-225-027-0000 20-17-225-027-0000 20-17-225-027-0000 20-17-225-027-0000 20-17-225-027-0000 20-17-225-027-0000 20-17-225-027-0000 20-17-225-027-0000 | 5959 S RACINE AVE 1009 W 59TH ST 6207 S MARSHFIELD AVE 1345 W 59TH ST 1517 W 59TH ST 1517 W 59TH ST 2006 W 68TH PL 5832 S CARPENTER ST 6321 S MARSHFIELD AVE 6816 S MAY ST 5631 S CARPENTER ST 6149 S MAY ST 6618 S CARPENTER ST 6149 S MAY ST 6018 S ABENDEEN ST 6435 S HOYNE AVE 5121 S JUSTINE ST 5539 S ASHLAND AVE 5121 S JUSTINE ST 5392 S ASHLAND AVE 6302 S ASHLAND AVE 6302 S ASHLAND AVE 5302 S ASHLAND AVE 5302 S ASHLAND AVE 5749 S THROOP ST 6635 S SEELEY AVE 6001 S CARPENTER ST 6729 S RACINE AVE 5749 S THROOP ST 6032 S JUSTINE ST 5842 S CARPENTER ST 1110 W 59TH ST 5842 S CARPENTER ST 1110 W 59TH ST 5534 S ABERDEEN ST | Owned by City | B3-1 RS-3 B3-1 RS-3 RS-3 RS-3 RS-3 RS-3 RS-3 RS-3 RS-3 | 16 ENGLEWOOD 16 WEST ENGLEWOOD 16 MEST ENGLEWOOD 16 NEW CITY 16 WEST ENGLEWOOD 16 NEW CITY 16 ENGLEWOOD 16 MEST ENGLEWOOD 16 WEST ENGLEWOOD 16 ENGLEWOOD | Unverified - Partially Verified - Partially Verified - Unverified - Partially Verified | |
| 20-17-400-028-0000 20-17-403-005-0000 20-18-431-003-0000 20-17-304-005-0000 20-17-304-005-0000 20-17-301-004-0000 20-17-301-004-0000 20-17-226-027-0000 20-17-226-027-0000 20-17-211-012-0000 20-17-417-022-0000 20-17-417-022-0000 20-17-408-026-0000 20-17-408-026-0000 20-17-409-026-0000 20-17-100-011-0000 20-19-113-013-0000 20-08-301-014-0000 20-17-100-011-0000 20-17-122-012-0000 20-17-122-012-0000 20-17-122-010-0000 20-17-122-010-0000 20-17-122-010-0000 20-17-122-010-0000 20-17-122-010-0000 20-17-122-010-0000 20-17-122-010-0000 20-17-122-010-0000 20-17-122-010-0000 20-17-210-028-0000 20-17-114-002-0000 20-17-114-002-0000 20-17-114-002-0000 20-17-114-00000 20-17-114-00000 20-17-114-00000 20-17-114-00000 20-17-114-00000 20-17-114-00000 20-17-114-00000 20-17-114-00000 20-17-114-00000 20-17-114-00000 20-17-114-000000 20-17-114-000000 20-17-114-000000 20-17-114-0000000 20-17-114-0000000000000000000000000000000 | 5959 S RACINE AVE 1009 W 59TH ST 6207 S MARSHFIELD AVE 1345 W 59TH ST 1517 W 59TH ST 1517 W 59TH ST 2006 W 68TH PL 5832 S CARPENTER ST 6321 S MARSHFIELD AVE 6816 S MAY ST 5631 S CARPENTER ST 6149 S MAY ST 5631 S CARPENTER ST 6149 S MAY ST 6001 S ASHLAND AVE 1152 W 61ST ST 6018 S ABERDEEN ST 6435 S HOYNE AVE 5121 S JUSTINE ST 5539 S ASHLAND AVE 5121 S JUSTINE ST 5539 S ASHLAND AVE 6008 S DAMEN AVE 5302 S ASHLAND AVE 6008 S DAMEN AVE 5302 S ASHLAND AVE 5749 S THROOP ST 6633 S SEELEY AVE 6001 S CARPENTER ST 6729 S RACINE AVE 5749 S THROOP ST 6838 S JUSTINE ST 5842 S CARPENTER ST 1100 W 59TH ST 5842 S CARPENTER ST 1110 W 59TH ST 5633 S THROOP ST | Owned by City | B3-1 RS-3 B3-1 RS-3 RS-3 RS-3 RS-3 RS-3 RS-3 RS-3 RS-3 | 16 ENGLEWOOD 16 WEST ENGLEWOOD 16 WEST ENGLEWOOD 16 MEST ENGLEWOOD 16 MEST ENGLEWOOD 16 WEST ENGLEWOOD 16 WEST ENGLEWOOD 16 WEST ENGLEWOOD 16 WEST ENGLEWOOD 16 WEST ENGLEWOOD 16 ENGLEWOOD 16 WEST ENGLEWOOD | Unverified - Partially Verified - Partially Verified - Unverified - Partially Verified - P | |
| 20-17-400-028-0000 20-17-403-005-0000 20-17-304-005-0000 20-17-301-004-0000 20-17-301-004-0000 20-17-301-004-0000 20-19-301-6042-0000 20-19-307-004-0000 20-19-207-004-0000 20-19-207-004-0000 20-17-211-012-0000 20-17-410-702-0000 20-17-408-0000 20-19-13-0000 20-19-13-010-0000 20-19-13-010-0000 20-19-19-0000 20-19-19-0000 20-19-19-0000 20-19-19-0000 20-19-19-0000 20-19-19-0000 20-17-212-010-0000 20-17-212-010-0000 20-17-212-010-0000 20-17-212-010-0000 20-17-212-010-0000 20-17-212-010-0000 20-17-212-010-0000 20-17-212-010-0000 20-17-212-010-0000 20-17-212-010-0000 20-17-213-0000 20-17-214-0000 20-17-214-0000 20-17-304-004-0000 20-17-304-004-0000 20-17-304-004-0000 20-17-304-004-0000 20-17-304-004-0000 20-17-304-004-0000 20-17-304-004-0000 20-17-304-004-0000 20-17-304-004-0000 20-17-304-004-0000 20-17-304-004-0000 | 5959 S RACINE AVE 1009 W 59TH ST 1517 W 59TH ST 1517 W 59TH ST 2006 W 68TH PL 5832 S CARPENTER ST 6321 S MARSHFIELD AVE 6816 S MAY ST 5631 S CARPENTER ST 6315 S MARSHFIELD AVE 6816 S MAY ST 6001 S ASHLAND AVE 1152 W 61ST ST 6001 S ASHLAND AVE 1152 W 61ST ST 6001 S ASHLAND AVE 1152 W 61ST ST 6031 S ABRODEN ST 6435 S HOYNE AVE 5121 S JUSTINE ST 5539 S ASHLAND AVE 5121 S JUSTINE ST 5302 S ASHLAND AVE 6608 S DAMEN AVE 5714 S GREEN ST 1036 W 69TH ST 6635 S SELELY AVE 6001 S CARPENTER ST 6729 S RACINE AVE 5749 S THROOP ST 6838 S JUSTINE ST 5842 S CARPENTER ST 1110 W 59TH ST 5534 S ABERDEEN ST 5534 S ABERDEEN ST 5535 S THROOP ST 1349 W 59TH ST 1349 W 59TH ST 15400 W 59TH ST 15400 W 59TH ST 15400 S MAY ST 15909 W 51ST ST | Owned by City | B3-1 RS-3 B3-1 RS-2 RS-3 RS-3 RS-3 RS-3 RS-3 RS-3 RS-3 RS-3 | 16 ENGLEWOOD 16 WEST ENGLEWOOD 16 WEST ENGLEWOOD 16 WEST ENGLEWOOD 16 WEST ENGLEWOOD 16 WEST ENGLEWOOD 16 NEW CITY 16 WEST ENGLEWOOD 16 WEST ENGLEWOOD 16 WEST ENGLEWOOD 16 WEST ENGLEWOOD 16 ENGLEWOOD 16 WEST ENGLEWOOD 16 ENGLEWOOD 16 ENGLEWOOD 16 ENGLEWOOD 16 ENGLEWOOD 16 ENGLEWOOD | Unverified - Partially Verified - Partially Verified - Unverified - Un | |
| 20-17-400-028-0000 20-17-403-005-0000 20-17-304-005-0000 20-17-304-005-0000 20-17-304-005-0000 20-17-304-005-0000 20-17-206-027-0000 20-17-226-027-0000 20-17-211-012-0000 20-17-211-012-0000 20-17-408-026-0000 20-17-408-026-0000 20-17-408-026-0000 20-17-408-026-0000 20-17-408-026-0000 20-17-408-026-0000 20-19-113-013-0000 20-19-129-025-0000 20-17-109-0000 20-17-109-0000 20-17-109-0000 20-17-109-0000 20-17-109-0000 20-17-122-013-0000 20-17-122-013-0000 20-17-122-013-0000 20-17-122-013-0000 20-17-122-013-0000 20-17-122-013-0000 20-17-123-010-0000 20-17-124-010-0000 20-17-125-027-0000 20-17-140-0000 20-17-140-0000 20-17-140-0000 20-17-140-0000 20-17-140-0000 20-17-140-0000 20-17-140-0000 20-17-140-0000 20-17-140-0000 20-17-140-0000 20-17-140-0000 20-17-140-00000 20-17-140-00000 20-17-140-00000 20-17-140-00000 20-10-00000000000000000000000000 | 5959 S RACINE AVE 1009 W 59TH ST 1517 W 59TH ST 1517 W 59TH ST 2006 W 68TH PI 5832 S CARPENTER ST 6321 S MARSHFIELD AVE 6816 S MAY ST 5631 S CARPENTER ST 6321 S MARSHFIELD AVE 6816 S MAY ST 5631 S CARPENTER ST 6149 S MAY ST 6001 S ASHLAND AVE 1152 W 61ST ST 6018 S ABERDEEN ST 6435 S HOYNE AVE 5121 S JUSTINE ST 5392 S ASHLAND AVE 5121 S JUSTINE ST 5392 S ASHLAND AVE 5302 S ASHLAND AVE 6608 S DAMEN AVE 5302 S ASHLAND AVE 5303 S SEELEY AVE 6603 S CARPENTER ST 6729 S RACINE AVE 5749 S THROOP ST 6838 S JUSTINE ST 6838 S JUSTINE ST 5842 S CARPENTER ST 1110 W 59TH ST 5534 S ABERDEEN ST 5533 S THROOP ST 1349 W 59TH ST 6240 S MAY ST 1509 W 51ST ST 1535 W 63RD ST | Owned by City | B3-1 RS-3 B3-1 RS-2 RS-3 RS-3 RS-3 RS-3 RS-3 RS-3 RS-3 RS-3 | 16 ENGLEWOOD 16 WEST ENGLEWOOD 16 WEST ENGLEWOOD 16 NEW CITY 16 WEST ENGLEWOOD 16 NEW CITY 16 ENGLEWOOD 16 NEW CITY 16 ENGLEWOOD 16 WEST ENGLEWOOD 16 WEST ENGLEWOOD 16 WEST ENGLEWOOD 16 WEST ENGLEWOOD 16 WEST ENGLEWOOD 16 WEST ENGLEWOOD 16 ENGLEWOOD | Unverified - Partially Verified - | |
| 20-17-400-028-0000 20-17-403-005-0000 20-18-431-003-0000 20-17-304-005-0000 20-17-304-005-0000 20-17-301-004-0000 20-17-216-027-0000 20-17-226-027-0000 20-17-211-012-0000 20-17-211-012-0000 20-17-417-022-0000 20-17-408-026-0000 20-17-408-026-0000 20-17-409-026-0000 20-17-409-026-0000 20-17-100-011-0000 20-17-100-011-0000 20-17-100-011-0000 20-17-121-010-0000 20-17-121-010-0000 20-17-121-010-0000 20-17-121-010-0000 20-17-121-010-0000 20-17-121-010-0000 20-17-121-010-0000 20-17-121-010-0000 20-17-121-010-0000 20-17-121-010-0000 20-17-121-010-0000 20-17-121-010-0000 20-17-121-010-0000 20-17-121-010-0000 20-17-121-010-0000 20-17-121-010-0000 20-17-121-010-0000 20-17-121-010-0000 20-17-121-010-0000 20-17-114-012-0000 20-17-114-012-0000 20-17-114-012-0000 20-17-114-010-0000 20-17-114-010-0000 20-17-114-010-0000 20-17-114-010-0000 20-17-114-010-0000 20-17-114-010-0000 20-18-416-026-0000 | 5959 S RACINE AVE 1009 W 59TH ST 6207 S MARSHFIELD AVE 1345 W 59TH ST 1517 W 59TH ST 1517 W 59TH ST 2006 W 68TH PL 5832 S CARPENTER ST 6321 S MARSHFIELD AVE 6816 S MAY ST 5631 S CARPENTER ST 6149 S MAY ST 6018 S AGHENTER ST 6149 S MAY ST 6018 S ABERDEEN ST 6435 S HOYNE AVE 5121 S JUSTINE ST 5539 S ASHLAND AVE 5121 S JUSTINE ST 5539 S ASHLAND AVE 6008 S DAMEN AVE 5302 S ASHLAND AVE 6008 S DAMEN AVE 5302 S ASHLAND AVE 5302 S ASHLAND AVE 5749 S THROOP ST 6035 S SEELEY AVE 6001 S CARPENTER ST 6729 S RACINE AVE 5749 S THROOP ST 6838 S JUSTINE ST 5842 S CARPENTER ST 1100 W 59TH ST 5534 S ABERDEEN ST 5533 S ABREDEEN ST 5633 S THROOP ST 1100 W 59TH ST 5534 S ABERDEEN ST 5633 S THROOP ST 1509 W 51ST ST 1509 W 51ST ST 1509 W 51ST ST 1538 W 63RD ST 6108 S WINCHESTER AVE | Owned by City | B3-1 RS-3 B3-1 RS-3 RS-3 RS-3 RS-3 RS-3 RS-3 RS-3 RS-3 | 16 ENGLEWOOD 16 WEST ENGLEWOOD 16 WEST ENGLEWOOD 16 MEST ENGLEWOOD 16 MEST ENGLEWOOD 16 MEST ENGLEWOOD 16 WEST ENGLEWOOD 16 WEST ENGLEWOOD 16 ENGLEWOOD 16 ENGLEWOOD 16 ENGLEWOOD 16 ENGLEWOOD 16 ENGLEWOOD 16 WEST ENGLEWOOD 16 WEST ENGLEWOOD 16 WEST ENGLEWOOD 16 MEST ENGLEWOOD 16 ENGLEWOOD | Unverified - Partially Verified - | |
| 20-17-400-028-0000 20-17-403-005-0000 20-17-304-005-0000 20-17-304-005-0000 20-17-301-004-0000 20-17-301-004-0000 20-17-226-027-0000 20-17-226-027-0000 20-17-211-012-0000 20-17-211-012-0000 20-17-408-0000 20-17-408-0000 20-17-408-0000 20-17-408-0000 20-19-113-013-0000 20-19-113-013-0000 20-19-113-013-0000 20-19-113-013-0000 20-19-113-013-0000 20-19-113-013-0000 20-17-212-013-0000 20-17-212-013-0000 20-17-129-010-0000 20-17-129-010-0000 20-17-129-010-0000 20-17-111-0010-0000 20-17-111-0010-0000 20-17-111-0010-0000 20-17-111-0010-0000 20-17-111-0010-0000 20-17-111-0010-0000 20-17-111-0010-0000 20-17-111-0010-0000 20-17-111-0010-0000 20-17-111-0010-0000 20-17-111-0010-0000 20-17-111-0010-0000 20-17-111-0010-0000 20-17-111-0010-0000 20-17-111-0010-0000 20-17-111-0010-0000 20-17-111-0010-0000 20-17-114-002-0000 20-17-1424-030-0000 20-17-1424-030-0000 20-18-416-026-0000 20-18-416-026-00000 20-10-046-016-0000 | 5995 RACINE AVE 1009 W 59TH ST 1517 W 59TH ST 1518 ST 1518 ST 1519 S | Owned by City | B3-1 RS-3 B3-1 RS-2 RS-3 RS-3 RS-3 RS-3 RS-3 RS-3 RS-3 RS-3 | 16 ENGLEWOOD 16 WEST ENGLEWOOD 16 WEST ENGLEWOOD 16 WEST ENGLEWOOD 16 WEST ENGLEWOOD 16 WEST ENGLEWOOD 16 NEW CITY 16 WEST ENGLEWOOD 16 WEST ENGLEWOOD 16 WEST ENGLEWOOD 16 NEW CITY 16 WEST ENGLEWOOD 16 NEW CITY | Unverified - Partially Verified - Partially Verified - Unverified - Un | |
| 20-17-400-028-0000 20-17-403-005-0000 20-18-431-003-0000 20-17-304-005-0000 20-17-304-005-0000 20-17-301-004-0000 20-17-216-027-0000 20-17-226-027-0000 20-17-211-012-0000 20-17-211-012-0000 20-17-417-022-0000 20-17-408-026-0000 20-17-408-026-0000 20-17-409-026-0000 20-17-409-026-0000 20-17-100-011-0000 20-17-100-011-0000 20-17-100-011-0000 20-17-121-010-0000 20-17-121-010-0000 20-17-121-010-0000 20-17-121-010-0000 20-17-121-010-0000 20-17-121-010-0000 20-17-121-010-0000 20-17-121-010-0000 20-17-121-010-0000 20-17-121-010-0000 20-17-121-010-0000 20-17-121-010-0000 20-17-121-010-0000 20-17-121-010-0000 20-17-121-010-0000 20-17-121-010-0000 20-17-121-010-0000 20-17-121-010-0000 20-17-121-010-0000 20-17-114-012-0000 20-17-114-012-0000 20-17-114-012-0000 20-17-114-010-0000 20-17-114-010-0000 20-17-114-010-0000 20-17-114-010-0000 20-17-114-010-0000 20-17-114-010-0000 20-18-416-026-0000 | 5959 S RACINE AVE 1009 W 59TH ST 6207 S MARSHFIELD AVE 1345 W 59TH ST 1517 W 59TH ST 1517 W 59TH ST 2006 W 68TH PL 5832 S CARPENTER ST 6321 S MARSHFIELD AVE 6816 S MAY ST 5631 S CARPENTER ST 6149 S MAY ST 6018 S AGHENTER ST 6149 S MAY ST 6018 S ABERDEEN ST 6435 S HOYNE AVE 5121 S JUSTINE ST 5539 S ASHLAND AVE 5121 S JUSTINE ST 5539 S ASHLAND AVE 6008 S DAMEN AVE 5302 S ASHLAND AVE 6008 S DAMEN AVE 5302 S ASHLAND AVE 5302 S ASHLAND AVE 5749 S THROOP ST 6035 S SEELEY AVE 6001 S CARPENTER ST 6729 S RACINE AVE 5749 S THROOP ST 6838 S JUSTINE ST 5842 S CARPENTER ST 1100 W 59TH ST 5534 S ABERDEEN ST 5533 S ABREDEEN ST 5633 S THROOP ST 1100 W 59TH ST 5534 S ABERDEEN ST 5633 S THROOP ST 1509 W 51ST ST 1509 W 51ST ST 1509 W 51ST ST 1538 W 63RD ST 6108 S WINCHESTER AVE | Owned by City | B3-1 RS-3 B3-1 RS-3 RS-3 RS-3 RS-3 RS-3 RS-3 RS-3 RS-3 | 16 ENGLEWOOD 16 WEST ENGLEWOOD 16 WEST ENGLEWOOD 16 MEST ENGLEWOOD 16 MEST ENGLEWOOD 16 MEST ENGLEWOOD 16 WEST ENGLEWOOD 16 WEST ENGLEWOOD 16 ENGLEWOOD 16 ENGLEWOOD 16 ENGLEWOOD 16 ENGLEWOOD 16 ENGLEWOOD 16 WEST ENGLEWOOD 16 WEST ENGLEWOOD 16 WEST ENGLEWOOD 16 MEST ENGLEWOOD 16 ENGLEWOOD | Unverified - Partially Verified - | |
| 20-17-400-028-0000 20-17-403-005-0000 20-17-304-005-0000 20-17-304-005-0000 20-17-304-005-0000 20-17-304-005-0000 20-17-206-027-0000 20-17-226-027-0000 20-17-211-012-0000 20-17-417-022-0000 20-17-418-040-0000 20-17-418-040-0000 20-17-408-026-0000 20-17-13-013-0000 20-18-13-013-0000 20-19-113-013-0000 20-19-113-013-0000 20-19-113-013-0000 20-19-113-013-0000 20-17-100-011-00000 20-19-129-025-0000 20-17-100-011-00000 20-17-100-011-00000 20-17-127-013-010000 20-17-127-013-010000 20-17-127-013-010000 20-17-127-013-010000 20-17-127-013-010000 20-17-13-010-0000 20-17-13-010-0000 20-17-13-010-0000 20-17-13-010-0000 20-17-1424-030-00000 20-17-424-030-00000 20-00-00000 20-00000000000000 | 5959 S RACINE AVE 1009 W 59TH ST 1517 W 59TH ST 1517 W 59TH ST 2006 W 68TH PL 5832 S CARPENTER ST 6321 S MARSHFIELD AVE 6816 S MAY ST 5631 S CARPENTER ST 6321 S MARSHFIELD AVE 6816 S MAY ST 5631 S CARPENTER ST 6149 S MAY ST 6001 S ASHLAND AVE 1152 W 61ST ST 6001 S ASHLAND AVE 1152 W 61ST ST 6018 S ABERDEEN ST 6435 S HOYNE AVE 5121 S JUSTINE ST 5392 S ASHLAND AVE 5302 S ASHLAND AVE 5121 S JUSTINE ST 5393 S ASHLAND AVE 5302 S ASHLAND AVE 5303 S JUSTINE ST 6635 S SEELEY AVE 6001 S CARPENTER ST 6729 S RACINE AVE 5749 S THROOP ST 6032 S JUSTINE ST 5842 S CARPENTER ST 1101 W 59TH ST 5534 S ABERDEEN ST 5534 S ABERDEEN ST 5535 ST STROOP ST 11034 W 59TH ST 15240 S MAY ST 1509 W 51ST ST 1538 W 63RD ST 6188 S WINCHESTER AVE 5139 S PAULINA ST | Owned by City | B3-1 RS-3 B3-1 RS-3 RS-3 RS-3 RS-3 RS-3 RS-3 RS-3 RS-3 | 16 ENGLEWOOD 16 WEST ENGLEWOOD 16 WEST ENGLEWOOD 16 NEW CITY 16 WEST ENGLEWOOD 16 NEW CITY 16 ENGLEWOOD 16 WEST ENGLEWOOD 16 WEST ENGLEWOOD 16 WEST ENGLEWOOD 16 WEST ENGLEWOOD 16 ENGLEWOOD 16 WEST ENGLEWOOD 16 NEW CITY 16 WEST ENGLEWOOD 16 NEW CITY 16 WEST ENGLEWOOD | Unverified - Partially Verified - Unverified - Partially Verified - Unverified | |
| 20-17-400-028-0000 20-17-403-005-0000 20-18-431-003-0000 20-17-304-005-0000 20-17-304-005-0000 20-17-301-004-0000 20-17-301-004-0000 20-17-226-027-0000 20-17-226-027-0000 20-17-211-012-0000 20-17-417-022-0000 20-17-417-022-0000 20-17-408-026-0000 20-17-408-026-0000 20-17-409-026-0000 20-17-409-026-0000 20-17-100-011-0000 20-19-113-013-0000 20-19-113-013-0000 20-17-122-023-0000 20-17-122-023-0000 20-17-122-010-0000 20-17-122-010-0000 20-17-122-010-0000 20-17-122-010-0000 20-17-122-010-0000 20-17-122-010-0000 20-17-122-010-0000 20-17-124-010-0000 20-17-124-010-0000 20-17-100-010-0000 20-17-100-010-0000 20-17-100-010-0000 20-17-100-010-0000 20-17-100-010-0000 20-17-100-010-0000 20-17-100-0000 20-17-100-0000 20-17-100-0000 20-17-100-0000 20-17-100-0000 20-17-100-00000 20-17-100-00000 20-17-100-00000 20-17-100-000000 20-17-100-000000 20-17-332-00000 20-17-332-000000 20-17-332-0000000 20-17-332-029-0000 | 5959 S RACINE AVE 1009 W 59TH ST 6207 S MARSHFIELD AVE 1345 W 59TH ST 1517 W 59TH ST 1517 W 59TH ST 2006 W 68TH PL 5832 S CARPENTER ST 6321 S MARSHFIELD AVE 6816 S MAY ST 5631 S CARPENTER ST 6321 S MARSHFIELD AVE 6816 S MAY ST 5631 S CARPENTER ST 6149 S MAY ST 6001 S ASHLAND AVE 1152 W 61ST ST 6018 S ABERDEEN ST 6435 S HOYNE AVE 5121 S JUSTINE ST 5539 S ASHLAND AVE 5121 S JUSTINE ST 5539 S ASHLAND AVE 6608 S DAMEN AVE 5302 S ASHLAND AVE 6608 S DAMEN AVE 5302 S ASHLAND AVE 5749 S THROOP ST 6633 S SEELEY AVE 6001 S CARPENTER ST 6729 S RACINE AVE 5749 S THROOP ST 6838 S JUSTINE ST 5842 S CARPENTER ST 1110 W 59TH ST 5633 S THROOP ST 1100 S 571 S THROOP ST 1103 W 59TH ST 1563 S A SHERDEEN ST 1563 S THROOP ST 1563 S S ST ST 1563 S S SPAULINA ST 1585 W 63RD ST 6108 S WINCHESTER AVE 5139 S PAULINA ST 1548 W 69TH ST 1548 W 69TH ST 1548 W 69TH ST | Owned by City | B3-1 RS-3 RS-3 RS-3 RS-3 RS-3 RS-3 RS-3 RS-3 | 16 ENGLEWOOD 16 WEST ENGLEWOOD 16 WEST ENGLEWOOD 16 NEW CITY 16 WEST ENGLEWOOD 16 NEW CITY 16 ENGLEWOOD 16 WEST ENGLEWOOD 16 WEST ENGLEWOOD 16 WEST ENGLEWOOD 16 WEST ENGLEWOOD 16 NEW CITY 16 WEST ENGLEWOOD 16 NEW CITY 16 WEST ENGLEWOOD 16 NEW CITY 16 WEST ENGLEWOOD | Unverified - Partially Verified - Unverified | |
| 20-17-400-028-0000 20-17-403-005-0000 20-18-431-003-0000 20-17-304-005-0000 20-17-304-005-0000 20-17-301-004-0000 20-17-301-004-0000 20-17-226-027-0000 20-17-226-027-0000 20-17-211-012-0000 20-17-417-022-0000 20-17-417-022-0000 20-17-408-026-0000 20-17-409-026-0000 20-17-409-026-0000 20-17-100-011-0000 20-17-100-011-0000 20-17-100-011-0000 20-17-121-010-0000 20-17-121-010-0000 20-17-121-010-0000 20-17-121-010-0000 20-17-121-010-0000 20-17-121-010-0000 20-17-121-010-0000 20-17-121-010-0000 20-17-121-010-0000 20-17-121-010-0000 20-17-121-010-0000 20-17-121-010-0000 20-17-121-010-0000 20-17-121-010-0000 20-17-121-010-0000 20-17-121-010-0000 20-17-121-010-0000 20-17-114-010-0000 20-17-114-010-0000 20-17-114-010-0000 20-17-114-010-0000 20-17-114-010-0000 20-17-114-010-0000 20-17-114-010-0000 20-17-114-010-0000 20-17-114-010-0000 20-17-114-010-0000 20-17-114-010-0000 20-17-114-010-0000 20-17-114-010-0000 20-17-114-010-0000 20-17-114-010-0000 20-17-116-010-0000 20-17-116-010-0000 20-17-116-000000 20-17-116-00000000 20-17-116-00000000 20-20-016-0000 | 5959 S RACINE AVE 1009 W 59TH ST 6207 S MARSHFIELD AVE 1345 W 59TH ST 1517 W 59TH ST 1517 W 59TH ST 1517 W 59TH ST 1517 W 59TH ST 16321 S MARSHFIELD AVE 6816 S MAY ST 6321 S MARSHFIELD AVE 6816 S MAY ST 6631 S CARPENTER ST 6149 S MAY ST 6618 S CARPENTER ST 6149 S MAY ST 6018 S ABERDEEN ST 6435 S HOYNE AVE 5121 S JUSTINE ST 5539 S ASHLAND AVE 5121 S JUSTINE ST 5539 S ASHLAND AVE 6608 S DAMEN AVE 5302 S ASHLAND AVE 6714 S GREEN ST 1036 W 69TH ST 1036 W 69TH ST 6635 S SEELEY AVE 6001 S CARPENTER ST 1072 S RACINE AVE 5749 S THROOP ST 6638 S JUSTINE ST 5842 S CARPENTER ST 1110 W 59TH ST 5633 S HOROD ST 1110 W 59TH ST 5633 S THROOP ST 1509 W 51ST ST 1509 W 51ST ST 1509 W 51ST ST 1509 W 51ST ST 1535 W 63RD ST 15135 W 63RD ST 15135 W 63RD ST 51153 S PAULINA ST 1548 W 69TH ST 1522 W 63RD ST 5711 S ASHLAND AVE 6830 S CARPENTER ST | Owned by City Ow | B3-1 RS-3 B3-1 RS-3 RS-3 RS-3 RS-3 RS-3 RS-3 RS-3 RS-3 | 16 ENGLEWOOD 16 WEST ENGLEWOOD 16 WEST ENGLEWOOD 16 NEW CITY 16 WEST ENGLEWOOD 16 NEW CITY 16 ENGLEWOOD 16 MEST ENGLEWOOD 16 ENGLEWOOD 16 WEST ENGLEWOOD 16 ENGLEWOOD 16 ENGLEWOOD 16 ENGLEWOOD 16 ENGLEWOOD 16 ENGLEWOOD 16 WEST ENGLEWOOD 16 ENGLEWOOD 16 ENGLEWOOD 16 ENGLEWOOD 16 ENGLEWOOD 16 ENGLEWOOD 16 WEST ENGLEWOOD 16 NEW CITY 16 WEST ENGLEWOOD 16 ENGLEWOOD 16 ENGLEWOOD | Unverified - Partially Verified - | |
| 20-17-400-028-0000 20-17-403-005-0000 20-17-304-005-0000 20-17-304-005-0000 20-17-304-005-0000 20-17-304-005-0000 20-17-206-027-0000 20-17-226-027-0000 20-17-211-012-0000 20-17-408-026-0000 20-17-408-026-0000 20-17-408-026-0000 20-17-408-026-0000 20-17-408-026-0000 20-19-113-013-0000 20-19-113-013-0000 20-19-129-026-0000 20-19-129-026-0000 20-17-408-026-0000 20-17-408-026-0000 20-17-408-026-0000 20-17-408-026-0000 20-17-428-026-0000 20-17-129-010-0000 20-17-129-010-0000 20-17-129-010-0000 20-17-129-010-0000 20-17-129-0000 20-17-129-0000 20-17-129-0000 20-17-129-0000 20-17-129-0000 20-17-129-0000 20-17-129-0000 20-17-129-0000 20-17-129-0000 20-17-129-0000 20-17-304-0000 20-17-304-0000 20-17-304-0000 20-17-304-0000 20-17-304-0000 20-17-304-00000 20-17-332-029-0000 20-17-332-029-0000 20-17-332-029-0000 20-17-1304-00000 20-20-100-0000 20-20-100-0000 20-20-100-0000 20-20-116-0000 20-20-209-016-00000 20-19-403-016-00000 20-19-403-016-00000 20-19-403-016-00000 20-19-403-016-00000 20-19-403-016-00000 20-19-403-016-00000 20-19-403-016-00000 20-19-403-016-00000 20-19-403-016-00000 | 5995 K RACINE AVE 1009 W 59TH ST 1517 W 59TH ST 1517 W 59TH ST 2006 W 68TH PI 5832 S CARPENTER ST 6321 S MARSHFIELD AVE 6816 S MAY ST 6321 S MARSHFIELD AVE 6816 S MAY ST 6601 S ASHLAND AVE 1152 W 61ST ST 6001 S ASHLAND AVE 1152 W 61ST ST 6018 S ABENDEN ST 6435 S HOYNE AVE 5121 S JUSTINE ST 5392 S ASHLAND AVE 5302 S ASHLAND AVE 6508 S DAMEN AVE 6508 S DAMEN AVE 6608 S DAMEN AVE 6608 S DAMEN AVE 5302 S ASHLAND AVE 5302 S ASHLAND AVE 5302 S ASHLAND AVE 5302 S ASHLAND SE 6635 S SEELEY AVE 6001 S CARPENTER ST 6729 S RACINE AVE 5749 S THROOP ST 6638 S JUSTINE ST 6838 S JUSTINE ST 5842 S CARPENTER ST 1110 W 59TH ST 5534 S ABENDEEN ST 5534 S ABENDEEN ST 5534 S ABENDEEN ST 5534 S ABENDEEN ST 5535 ST HOOP ST 1349 W 59TH ST 15508 W 59TH ST 15509 W 51ST ST 1535 W 63RD ST 15159 W 51ST ST 1538 W 69TH ST 1222 W 63RD ST 5711 S ASHLAND AVE 6830 S CARPENTER ST 6443 S MAY ST 6733 S HONORE ST | Owned by City Ow | B3-1 RS-3 RS-3 RS-3 RS-3 RS-3 RS-3 RS-3 RS-3 | 16 ENGLEWOOD 16 WEST ENGLEWOOD 16 WEST ENGLEWOOD 16 ENGLEWOOD 16 ENGLEWOOD 16 ENGLEWOOD 16 WEST ENGLEWOOD 16 WEST ENGLEWOOD 16 ENGLEWOOD 16 ENGLEWOOD 16 WEST ENGLEWOOD 16 NEW CITY 16 WEST ENGLEWOOD 16 NEST ENGLEWOOD 16 NEST ENGLEWOOD 16 WEST ENGLEWOOD 16 WEST ENGLEWOOD | Unverified - Partially Verified - Vinverified - Vinverifie | |
| 20-17-400-028-0000 20-17-403-005-0000 20-18-431-003-0000 20-17-304-005-0000 20-17-304-005-0000 20-17-301-004-0000 20-17-301-004-0000 20-17-226-027-0000 20-17-226-027-0000 20-17-211-012-0000 20-17-417-022-0000 20-17-417-022-0000 20-17-408-026-0000 20-17-409-026-0000 20-17-409-026-0000 20-17-100-011-0000 20-17-100-011-0000 20-17-100-011-0000 20-17-121-010-0000 20-17-121-010-0000 20-17-121-010-0000 20-17-121-010-0000 20-17-121-010-0000 20-17-121-010-0000 20-17-121-010-0000 20-17-121-010-0000 20-17-121-010-0000 20-17-121-010-0000 20-17-121-010-0000 20-17-121-010-0000 20-17-121-010-0000 20-17-121-010-0000 20-17-121-010-0000 20-17-121-010-0000 20-17-121-010-0000 20-17-114-010-0000 20-17-114-010-0000 20-17-114-010-0000 20-17-114-010-0000 20-17-114-010-0000 20-17-114-010-0000 20-17-114-010-0000 20-17-114-010-0000 20-17-114-010-0000 20-17-114-010-0000 20-17-114-010-0000 20-17-114-010-0000 20-17-114-010-0000 20-17-114-010-0000 20-17-114-010-0000 20-17-116-010-0000 20-17-116-010-0000 20-17-116-000000 20-17-116-00000000 20-17-116-00000000 20-20-016-0000 | 5959 S RACINE AVE 1009 W 59TH ST 6207 S MARSHFIELD AVE 1345 W 59TH ST 1517 W 59TH ST 1517 W 59TH ST 1517 W 59TH ST 1517 W 59TH ST 16321 S MARSHFIELD AVE 6816 S MAY ST 6321 S MARSHFIELD AVE 6816 S MAY ST 6631 S CARPENTER ST 6149 S MAY ST 6618 S CARPENTER ST 6149 S MAY ST 6018 S ABERDEEN ST 6435 S HOYNE AVE 5121 S JUSTINE ST 5539 S ASHLAND AVE 5121 S JUSTINE ST 5539 S ASHLAND AVE 6608 S DAMEN AVE 5302 S ASHLAND AVE 6714 S GREEN ST 1036 W 69TH ST 1036 W 69TH ST 6635 S SEELEY AVE 6001 S CARPENTER ST 1072 S RACINE AVE 5749 S THROOP ST 6638 S JUSTINE ST 5842 S CARPENTER ST 1110 W 59TH ST 5633 S HOROD ST 1110 W 59TH ST 5633 S THROOP ST 1509 W 51ST ST 1509 W 51ST ST 1509 W 51ST ST 1509 W 51ST ST 1535 W 63RD ST 15135 W 63RD ST 15135 W 63RD ST 51153 S PAULINA ST 1548 W 69TH ST 1522 W 63RD ST 5711 S ASHLAND AVE 6830 S CARPENTER ST | Owned by City Ow | B3-1 RS-3 B3-1 RS-3 RS-3 RS-3 RS-3 RS-3 RS-3 RS-3 RS-3 | 16 ENGLEWOOD 16 WEST ENGLEWOOD 16 WEST ENGLEWOOD 16 NEW CITY 16 WEST ENGLEWOOD 16 NEW CITY 16 ENGLEWOOD 16 MEST ENGLEWOOD 16 ENGLEWOOD 16 WEST ENGLEWOOD 16 ENGLEWOOD 16 ENGLEWOOD 16 ENGLEWOOD 16 ENGLEWOOD 16 ENGLEWOOD 16 WEST ENGLEWOOD 16 ENGLEWOOD 16 ENGLEWOOD 16 ENGLEWOOD 16 ENGLEWOOD 16 ENGLEWOOD 16 WEST ENGLEWOOD 16 NEW CITY 16 WEST ENGLEWOOD 16 ENGLEWOOD 16 ENGLEWOOD | Unverified - Partially Verified - | |

| 20-07-408-029-0000 | 5210 S WINCHESTER AVE | Owned by City - | RS-3 | 16 NEW CITY | Unverified | - | - |
|------------------------------------------|----------------------------------------|---------------------------------|--------------|--------------------------------------|--------------------------|---|---|
| 20-20-301-034-0000 | 6726 S LAFLIN ST | Owned by City - | RS-3 | 16 WEST ENGLEWOOD | Unverified | - | - |
| 20-19-207-007-0000 | 6333 S MARSHFIELD AVE | Owned by City - | RS-3 | 16 WEST ENGLEWOOD | Unverified | - | - |
| 20-17-304-008-0000 | 1339 W 59TH ST | Owned by City - | RS-3 | 16 WEST ENGLEWOOD | Unverified | - | - |
| 20-17-114-029-0000 | 5610 S ELIZABETH ST | Owned by City - | RS-3 | 16 WEST ENGLEWOOD | Partially Verified | - | - |
| 20-08-301-021-0000 | 5135 S JUSTINE ST | Owned by City - | RS-3 | 16 NEW CITY | Unverified | - | - |
| 20-20-309-033-0000 | 6836 S LAFLIN ST | Owned by City - | RS-3 | 16 WEST ENGLEWOOD | Unverified | - | - |
| 20-07-305-056-0000 | 2032 W 52ND ST | Owned by City - | RS-3 | 16 NEW CITY | Unverified | - | - |
| 20-20-201-003-0000 | 1121 W 63RD ST | Owned by City - | C1-2 | 16 ENGLEWOOD | Unverified | - | - |
| 20-07-418-035-0000 | 5328 S HONORE ST | Owned by City - | RS-3 | 16 NEW CITY | Unverified | - | - |
| 20-08-301-013-0000 | 5119 S JUSTINE ST | Owned by City - | RS-3 | 16 NEW CITY | Unverified | - | _ |
| 20-07-408-047-0000 | 5256 S WINCHESTER AVE | Owned by City - | RS-3 | 16 NEW CITY | Unverified | - | - |
| 20-08-312-019-0000 | 5357 S ASHLAND AVE | Owned by City - | C1-2 | 16 NEW CITY | Unverified | - | - |
| 20-17-426-009-0000 | 6223 S ABERDEEN ST | Owned by City - | RS-3 | 16 ENGLEWOOD | Unverified | - | - |
| 20-17-202-013-0000 | 5529 S ABERDEEN ST | Owned by City - | RS-3 | 16 ENGLEWOOD | Unverified | - | _ |
| 20-17-301-010-0000 | 1501 W 59TH ST | Owned by City - | B3-1 | 16 WEST ENGLEWOOD | Unverified | - | _ |
| 20-20-110-038-0000 | 6436 S BISHOP ST | Owned by City - | RS-3 | 16 WEST ENGLEWOOD | Partially Verified | - | _ |
| 20-17-120-036-0000 | 5728 S ADA ST | Owned by City - | RS-3 | 16 WEST ENGLEWOOD | Unverified | - | _ |
| 20-17-110-019-0000 | 5647 S LAFLIN ST | Owned by City - | RS-3 | 16 WEST ENGLEWOOD | Partially Verified | - | _ |
| 20-17-426-021-0000 | 6208 S CARPENTER ST | Owned by City - | RS-3 | 16 ENGLEWOOD | Unverified | - | _ |
| 20-07-409-033-0000 | 5222 S WOLCOTT AVE | Owned by City - | RS-3 | 16 NEW CITY | Unverified | - | _ |
| 20-17-315-029-0000 | 6022 S RACINE AVE | Owned by City - | B1-1 | 16 WEST ENGLEWOOD | Partially Verified | - | _ |
| 20-20-210-023-0000 | 6406 S CARPENTER ST | Owned by City - | RS-3 | 16 ENGLEWOOD | Unverified | - | _ |
| 20-08-317-006-0000 | 5413 S JUSTINE ST | Owned by City - | RS-3 | 16 NEW CITY | Unverified | - | - |
| 20-17-418-005-0000 | 1047 W 61ST ST | Owned by City - | RS-3 | 16 ENGLEWOOD | Partially Verified | - | - |
| 20-19-112-015-0000 | 6441 S HAMILTON AVE | Owned by City - | RS-3 | 16 WEST ENGLEWOOD | Unverified | - | _ |
| 20-19-313-010-0000 | 6823 S BELL AVE | Owned by City - | M1-1 | 16 CHICAGO LAWN | Unverified | - | _ |
| 20-17-219-010-0000 | 5723 S CARPENTER ST | Owned by City - | RS-3 | 16 ENGLEWOOD | Unverified | - | _ |
| 20-17-103-006-0000 | 1401 W GARFIELD BLVD | Owned by City - | B3-2 | 16 WEST ENGLEWOOD | Unverified | - | _ |
| 20-17-222-027-0000 | 5726 S GREEN ST | Owned by City - | RS-3 | 16 ENGLEWOOD | Partially Verified | - | _ |
| 20-20-303-021-0000 | 6743 S BISHOP ST | Owned by City - | RS-3 | 16 WEST ENGLEWOOD | Unverified | - | _ |
| 20-20-208-047-0000 | 6450 S MAY ST | Owned by City - | RS-3 | 16 ENGLEWOOD | Unverified | = | _ |
| 20-20-111-012-0000 | 6429 S BISHOP ST | Owned by City - | RS-3 | 16 WEST ENGLEWOOD | Unverified | - | _ |
| 20-19-112-031-0000 | 6420 S HOYNE AVE | Owned by City - | RS-3 | 16 WEST ENGLEWOOD | Unverified | = | _ |
| 20-07-419-003-0000 | 5305 S HONORE ST | Owned by City - | RS-3 | 16 NEW CITY | Unverified | = | _ |
| 20-17-224-004-0000 | 5835 S RACINE AVE | Owned by City - | M1-1 | 16 ENGLEWOOD | Unverified | _ | _ |
| 20-17-318-013-0000 | 6129 S LAFLIN ST | Owned by City - | RS-3 | 16 WEST ENGLEWOOD | Partially Verified | = | _ |
| 20-17-122-045-0000 | 5752 S ELIZABETH ST | Owned by City - | RS-3 | 16 WEST ENGLEWOOD | Unverified | _ | _ |
| 20-19-308-008-0000 | 2107 W 67TH PL | Owned by City - | RS-2 | 16 WEST ENGLEWOOD | Unverified | _ | _ |
| 20-17-110-021-0000 | 1458 W 57TH ST | Owned by City - | RS-3 | 16 WEST ENGLEWOOD | Unverified | _ | _ |
| 20-20-225-027-0000 | 6620 S ABERDEEN ST | Owned by City - | RS-3 | 16 ENGLEWOOD | Unverified | _ | _ |
| 20-18-222-038-0000 | 5740 S MARSHFIELD AVE | Owned by City - | RS-3 | 16 WEST ENGLEWOOD | Unverified | | |
| 20-17-301-008-0000 | 1507 W 59TH ST | Owned by City - | B3-1 | 16 WEST ENGLEWOOD | Partially Verified | | |
| 20-18-222-020-0000 | 5751 S PAULINA ST | Owned by City - | RS-3 | 16 WEST ENGLEWOOD | Partially Verified | _ | _ |
| 20-17-300-041-0000 | 5953 S ASHLAND AVE | Owned by City - | C1-2 | 16 WEST ENGLEWOOD | Unverified | _ | _ |
| 20-20-202-032-0000 | 6338 S CARPENTER ST | Owned by City - | RS-3 | 16 ENGLEWOOD | Unverified | _ | _ |
| 20-17-129-019-0000 | 5812 S THROOP ST | Owned by City - | M1-1 | 16 WEST ENGLEWOOD | Partially Verified | _ | _ |
| 20-17-211-015-0000 | 5639 S CARPENTER ST | Owned by City - | RS-3 | 16 ENGLEWOOD | Unverified | _ | _ |
| 20-17-402-038-0000 | 5936 S CARPENTER ST | Owned by City - | RS-3 | 16 ENGLEWOOD | Partially Verified | = | _ |
| 20-17-125-033-0000 | 5856 S LAFLIN ST | Owned by City - | M1-1 | 16 WEST ENGLEWOOD | Partially Verified | - | _ |
| 20-17-327-010-0000 | 6233 S LAFLIN ST | Owned by City - | RS-3 | 16 WEST ENGLEWOOD | Partially Verified | - | _ |
| 20-17-418-010-0000 | 6111 S ABERDEEN ST | Owned by City - | RS-3 | 16 ENGLEWOOD | Partially Verified | - | - |
| 20-20-225-036-0000 | 6644 S ABERDEEN ST | Owned by City - | RS-3 | 16 ENGLEWOOD | Unverified | - | - |
| 20-17-424-018-0000 | 6210 S MAY ST | Owned by City - | RS-3 | 16 ENGLEWOOD | Partially Verified | - | - |
| 20-17-109-014-0000 | 5637 S JUSTINE ST | Owned by City - | RS-3 | 16 WEST ENGLEWOOD | Unverified | - | - |
| 20-17-426-020-0000 | 6206 S CARPENTER ST | Owned by City - | RS-3 | 16 ENGLEWOOD | Unverified | - | - |
| 20-18-222-026-0000 | 5708 S MARSHFIELD AVE | Owned by City - | RS-3 | 16 WEST ENGLEWOOD | Unverified | - | - |
| 20-17-427-032-0000 | 6238 S MORGAN ST | Owned by City - | RS-3 | 16 ENGLEWOOD | Unverified | - | - |
| 20-17-230-009-0000 | 5819 S PEORIA ST | Owned by City - | RS-3 | 16 ENGLEWOOD | Unverified | - | - |
| 20-17-110-048-0000 | 5656 S BISHOP ST | Owned by City - | RS-3 | 16 WEST ENGLEWOOD | Unverified | = | - |
| 20-18-207-003-0000 | 1619 W GARFIELD BLVD | Owned by City - | B3-2 | 16 WEST ENGLEWOOD | Unverified | = | - |
| 20-08-308-040-0000 | 5252 S JUSTINE ST | Owned by City - | RS-3 | 16 NEW CITY | Unverified | = | - |
| 20-17-109-043-0000 | 5654 S LAFLIN ST | Owned by City - | RS-3 | 16 WEST ENGLEWOOD | Unverified | = | - |
| 20-17-408-006-0000 | 6017 S RACINE AVE | Owned by City - | B1-1 | 16 ENGLEWOOD | Unverified | - | - |
| 20-19-406-011-0000 | 6719 S PAULINA ST | Owned by City - | RS-3 | 16 WEST ENGLEWOOD | Partially Verified | - | - |
| 20-17-316-005-0000 | 6113 S ASHLAND AVE | Owned by City - | B3-2 | 16 WEST ENGLEWOOD | Partially Verified | - | - |
| 20-17-408-045-0000 | 1140 W 61ST ST | Owned by City - | RS-3 | 16 ENGLEWOOD | Unverified | - | - |
| 20-19-122-020-0000 | 6551 S SEELEY AVE | Owned by City - | RS-3 | 16 WEST ENGLEWOOD | Unverified | - | - |
| 20-20-111-009-0000 | 6421 S BISHOP ST | Owned by City - | RS-3 | 16 WEST ENGLEWOOD | Unverified | - | - |
| 20-07-418-045-0000 | 5354 S HONORE ST | Owned by City - | RS-3 | 16 NEW CITY | Unverified | - | - |
| 20-18-431-015-0000 | 6239 S MARSHFIELD AVE | Owned by City - | RS-3 | 16 WEST ENGLEWOOD | Unverified | - | - |
| 20-17-208-011-0000 | 5627 S RACINE AVE | Owned by City - | RS-3 | 16 ENGLEWOOD | Partially Verified | - | - |
| 20-20-101-041-0000 | 6350 S LAFLIN ST | Owned by City - | RS-3 | 16 WEST ENGLEWOOD | Unverified | - | - |
| 20-07-415-003-0000 | 5209 S MARSHFIELD AVE | Owned by City - | RS-3 | 16 NEW CITY | Unverified | = | - |
| 20-17-427-002-0000 | 6203 S CARPENTER ST | Owned by City - | RS-3 | 16 ENGLEWOOD | Partially Verified | - | - |
| 20-17-119-016-0000 | 5739 S BISHOP ST | Owned by City - | RS-3 | 16 WEST ENGLEWOOD | Unverified | = | - |
| 20-17-122-032-0000 | 5719 S ELIZABETH ST | Owned by City - | RS-3 | 16 WEST ENGLEWOOD | Partially Verified | - | - |
| 20-17-223-016-0000 | 5751 S GREEN ST | Owned by City - | RS-3 | 16 ENGLEWOOD | Unverified | = | - |
| 20-18-214-040-0000 | 5642 S MARSHFIELD AVE | Owned by City - | RS-3 | 16 WEST ENGLEWOOD | Unverified | = | - |
| 20-17-202-021-0000 | 5518 S CARPENTER ST | Owned by City - | RS-3 | 16 ENGLEWOOD | Unverified | - | - |
| 20-18-215-016-0000 | 5641 S MARSHFIELD AVE | Owned by City - | RS-3 | 16 WEST ENGLEWOOD | Partially Verified | = | - |
| 20-08-301-018-0000 | 5129 S JUSTINE ST | Owned by City - | RS-3 | 16 NEW CITY | Unverified | - | - |
| 20-07-400-035-0000 | 5144 S WINCHESTER AVE | Owned by City - | RS-3 | 16 NEW CITY | Unverified | - | - |
| 20-17-230-028-0000 | 850 W 59TH ST | Owned by City - | C1-1 | 16 ENGLEWOOD | Unverified | - | - |
| 20-17-130-022-0000 | 5841 S THROOP ST | Owned by City - | M1-1 | 16 WEST ENGLEWOOD | Unverified | - | - |
| 20-17-213-001-0000 | 5601 S SANGAMON ST | Owned by City - | RS-3 | 16 ENGLEWOOD | Unverified | - | - |
| 20-17-118-047-0000 | 5758 S BISHOP ST | Owned by City - | RS-3 | 16 WEST ENGLEWOOD | Partially Verified | - | - |
| 20-18-416-023-0000 | 6100 S WINCHESTER AVE | Owned by City - | RS-3 | 16 WEST ENGLEWOOD | Partially Verified | Ē | - |
| 20-20-111-011-0000 | 6425 S BISHOP ST | Owned by City - | RS-3 | 16 WEST ENGLEWOOD | Unverified | Ē | - |
| 20-18-230-002-0000 | 5803 S PAULINA ST | Owned by City - | RS-3 | 16 WEST ENGLEWOOD | Unverified | - | - |
| 20-17-425-039-0000 | 1110 W 63RD ST | Owned by City - | C1-2 | 16 ENGLEWOOD | Unverified | - | - |
| 20-17-219-006-0000 | 5713 S CARPENTER ST | Owned by City - | RS-3 | 16 ENGLEWOOD | Partially Verified | - | - |
| 20-20-201-047-0000 | 6356 S ABERDEEN ST | Owned by City - | RS-3 | 16 ENGLEWOOD | Unverified | - | - |
| 20-07-410-034-0000 | 5230 S HONORE ST | Owned by City - | RS-3 RS-3 | 16 NEW CITY | Unverified | - | - |
| 20-17-103-009-0000 | 5519 S BISHOP ST | Owned by City - | RS-3 RS-3 | 16 WEST ENGLEWOOD | Unverified | - | - |
| 20-07-418-001-0000 | 5301 S WOLCOTT AVE | Owned by City - | | 16 NEW CITY 16 WEST ENGLEWOOD | Unverified | | - |
| 20-19-107-036-0000 | 6340 S DAMEN AVE | Owned by City - Owned by City - | RS-3 RS-3 | 16 WEST ENGLEWOOD 16 WEST ENGLEWOOD | Unverified Unverified | | - |
| 20-20-110-024 0000 | 6402 S BISHOP ST | | RS-3 RS-3 | 16 WEST ENGLEWOOD 16 WEST ENGLEWOOD | Unverified | | - |
| 20-20-110-024-0000 | 6758 S ILISTINE ST | | | | | | |
| 20-20-300-044-0000 | 6758 S JUSTINE ST 6825 S RACINE AVE | Owned by City - Owned by City - | | | | - | - |
| 20-20-300-044-0000 20-20-416-008-0000 | 6825 S RACINE AVE | Owned by City - | RS-3 | 16 ENGLEWOOD | Partially Verified | - | - |
| 20-20-300-044-0000 | | | | | | - | - |

| 20-20-210-040-0000 | 6446 S CARPENTER ST | Owned by City - | RS-3 | 16 ENGLEWOOD | Partially Verified | | |
|--------------------|-----------------------|-----------------|---------|-------------------|--------------------|---|---|
| 20-07-410-026-0000 | 5210 S HONORE ST | Owned by City - | RS-3 | 16 NEW CITY | Unverified | | |
| 20-07-417-009-0000 | 5323 S WINCHESTER AVE | Owned by City - | RS-3 | 16 NEW CITY | Unverified | | |
| 20-17-102-009-0000 | 1435 W GARFIELD BLVD | Owned by City - | RT-4 | 16 WEST ENGLEWOOD | Unverified | | |
| 20-17-416-003-0000 | 6107 S RACINE AVE | Owned by City - | RS-3 | 16 ENGLEWOOD | Partially Verified | | |
| 20-07-409-029-0000 | 5214 S WOLCOTT AVE | Owned by City - | RS-3 | 16 NEW CITY | Unverified | | |
| 20-17-417-035-0000 | 6148 S ABERDEEN ST | Owned by City - | RS-3 | 16 ENGLEWOOD | Partially Verified | | |
| 20-17-423-051-0000 | 806 W 63RD ST | Owned by City - | PD 1227 | 16 ENGLEWOOD | Unverified | | |
| 20-17-401-033-0000 | 5922 S ABERDEEN ST | Owned by City - | RS-3 | 16 ENGLEWOOD | Unverified | | |
| 20-17-226-040-0000 | 1036 W 59TH ST | Owned by City - | B3-1 | 16 ENGLEWOOD | Partially Verified | | |
| 20-17-402-036-0000 | 5932 S CARPENTER ST | Owned by City - | RS-3 | 16 ENGLEWOOD | Unverified | | |
| 20-20-201-006-0000 | 1113 W 63RD ST | Owned by City - | C1-2 | 16 ENGLEWOOD | Unverified | | |
| 20-17-109-022-0000 | 5659 S JUSTINE ST | Owned by City - | RS-3 | 16 WEST ENGLEWOOD | Unverified | | |
| 20-20-200-027-0000 | 6320 S MAY ST | Owned by City - | RS-3 | 16 ENGLEWOOD | Unverified | | |
| 20-07-418-014-0000 | 5335 S WOLCOTT AVE | Owned by City - | RS-3 | 16 NEW CITY | Unverified | - | |
| 20-17-229-027-0000 | 5842 S PEORIA ST | Owned by City - | RS-3 | 16 ENGLEWOOD | Unverified | | |
| 20-17-427-001-0000 | 6201 S CARPENTER ST | Owned by City - | RS-3 | 16 ENGLEWOOD | Unverified | - | |
| 20-17-418-025-0000 | 6153 S ABERDEEN ST | Owned by City - | RS-3 | 16 ENGLEWOOD | Unverified | - | |
| 20-17-332-028-0000 | 1226 W 63RD ST | Owned by City - | C1-2 | 16 WEST ENGLEWOOD | Unverified | | |
| 20-20-104-001-0000 | 1357 W 63RD ST | Owned by City - | PD 911 | 16 WEST ENGLEWOOD | Unverified | | |
| 20-07-305-059-0000 | 2024 W 52ND ST | Owned by City - | RS-3 | 16 NEW CITY | Unverified | | |
| 20-17-130-021-0000 | 5839 S THROOP ST | Owned by City - | M1-1 | 16 WEST ENGLEWOOD | Unverified | | |
| 20-20-225-035-0000 | 6642 S ABERDEEN ST | Owned by City - | RS-3 | 16 ENGLEWOOD | Unverified | | |
| 20-17-118-028-0000 | 5545 S BISHOP ST | Owned by City - | RS-3 | 16 WEST ENGLEWOOD | Unverified | - | |
| 20-20-102-040-0000 | 6348 S BISHOP ST | Owned by City - | RS-3 | 16 WEST ENGLEWOOD | Unverified | | |
| 20-17-424-029-0000 | 6238 S MAY ST | Owned by City - | RS-3 | 16 ENGLEWOOD | Unverified | | |
| 20-17-110-032-0000 | 5612 S BISHOP ST | Owned by City - | RS-3 | 16 WEST ENGLEWOOD | Unverified | | |
| 20-17-332-014-0000 | 6239 S ELIZABETH ST | Owned by City - | RS-3 | 16 WEST ENGLEWOOD | Unverified | | |
| 20-17-109-041-0000 | 5650 S LAFLIN ST | Owned by City - | RS-3 | 16 WEST ENGLEWOOD | Unverified | | |
| 20-17-401-036-0000 | 5928 S ABERDEEN ST | Owned by City - | RS-3 | 16 ENGLEWOOD | Partially Verified | | |
| 20-17-102-034-0000 | 5544 S BISHOP ST | Owned by City - | RS-3 | 16 WEST ENGLEWOOD | Unverified | | |
| 20-18-222-028-0000 | 5712 S MARSHFIELD AVE | Owned by City - | RS-3 | 16 WEST ENGLEWOOD | Unverified | | |
| 20-17-127-001-0000 | 5801 S BISHOP ST | Owned by City - | RS-3 | 16 WEST ENGLEWOOD | Unverified | | |
| 20-17-222-003-0000 | 5709 S PEORIA ST | Owned by City - | RS-3 | 16 ENGLEWOOD | Unverified | _ | |
| 20-17-109-039-0000 | 5646 S LAFLIN ST | Owned by City - | RS-3 | 16 WEST ENGLEWOOD | Unverified | _ | |
| 20-17-401-041-0000 | 5942 S ABERDEEN ST | Owned by City - | RS-3 | 16 ENGLEWOOD | Unverified | _ | |
| 20-17-425-004-0000 | 6209 S MAY ST | Owned by City - | RS-3 | 16 ENGLEWOOD | Unverified | _ | |
| 20-17-419-015-0000 | 6131 S CARPENTER ST | Owned by City - | RS-3 | 16 ENGLEWOOD | Unverified | _ | |
| 20-17-401-040-0000 | 5940 S ABERDEEN ST | Owned by City - | RS-3 | 16 ENGLEWOOD | Unverified | _ | |
| 20-07-424-033-0000 | 5438 S WINCHESTER AVE | Owned by City - | RS-3 | 16 NEW CITY | Unverified | | |
| 20-19-401-030-0000 | 6720 S WOLCOTT AVE | Owned by City - | RS-3 | 16 WEST ENGLEWOOD | Unverified | | |
| 20-17-115-040-0000 | 5640 S RACINE AVE | Owned by City - | B1-1 | 16 WEST ENGLEWOOD | Unverified | | |
| 20-17-400-012-0000 | 5919 S RACINE AVE | Owned by City - | RS-3 | 16 ENGLEWOOD | Partially Verified | | |
| 20-07-417-042-0000 | 5342 S WOLCOTT AVE | Owned by City - | RS-3 | 16 NEW CITY | Unverified | | |
| 20-17-330-021-0000 | 1314 W 63RD ST | Owned by City - | RS-3 | 16 WEST ENGLEWOOD | Unverified | | |
| 20-17-410-014-0000 | 6039 S ABERDEEN ST | Owned by City - | RS-3 | 16 ENGLEWOOD | Unverified | | |
| 20-20-410-042-0000 | 1034 W 69TH ST | Owned by City - | RS-3 | 16 ENGLEWOOD | Unverified | | |
| 20-08-308-039-0000 | 5250 S JUSTINE ST | Owned by City - | RS-3 | 16 NEW CITY | Unverified | | |
| 20-17-122-031-0000 | 5718 S ELIZABETH ST | Owned by City - | RS-3 | 16 WEST ENGLEWOOD | Unverified | _ | |
| 20-17-213-018-0000 | 5600 S PEORIA ST | Owned by City - | RS-3 | 16 ENGLEWOOD | Partially Verified | _ | |
| 20-17-419-010-0000 | 6119 S CARPENTER ST | Owned by City - | RS-3 | 16 ENGLEWOOD | Partially Verified | _ | |
| 20-17-224-023-0000 | 1152 W 59TH ST | Owned by City - | C1-1 | 16 ENGLEWOOD | Partially Verified | _ | |
| 20-07-423-028-0000 | 5308 S ASHLAND AVE | Owned by City - | C1-2 | 16 NEW CITY | Unverified | | |
| 20-07-425-002-0000 | 5403 S WINCHESTER AVE | Owned by City - | RS-3 | 16 NEW CITY | Unverified | _ | |
| 20-07-425-010-0000 | 5425 S WINCHESTER AVE | Owned by City - | RS-3 | 16 NEW CITY | Unverified | _ | |
| 20-17-408-041-0000 | 1150 W 61ST ST | Owned by City - | RS-3 | 16 ENGLEWOOD | Unverified | | |
| 20-17-121-024-0000 | 5700 S THROOP ST | Owned by City - | RS-3 | 16 WEST ENGLEWOOD | Partially Verified | | |
| 20-07-424-010-0000 | 5427 S DAMEN AVE | Owned by City - | RS-3 | 16 NEW CITY | Unverified | | |
| 20-17-315-041-0000 | 6052 S RACINE AVE | Owned by City - | B3-1 | 16 WEST ENGLEWOOD | Unverified | | |
| 20-20-300-012-0000 | 6733 S ASHLAND AVE | Owned by City - | B3-2 | 16 WEST ENGLEWOOD | Partially Verified | | |
| 20-07-422-032-0000 | 5320 S MARSHFIELD AVE | Owned by City - | RS-3 | 16 NEW CITY | Unverified | | |
| 20-07-417-021-0000 | 5351 S WINCHESTER AVE | Owned by City - | RS-3 | 16 NEW CITY | Unverified | - | |
| 20-17-200-006-0000 | 1141 W GARFIELD BLVD | Owned by City - | B3-2 | 16 ENGLEWOOD | Unverified | - | |
| 20-17-229-031-0000 | 916 W 59TH ST | Owned by City - | B3-1 | 16 ENGLEWOOD | Partially Verified | - | |
| 20-17-400-008-0000 | 1139 W 59TH ST | Owned by City - | B3-1 | 16 ENGLEWOOD | Partially Verified | - | |
| 20-07-411-014-0000 | 5237 S HONORE ST | Owned by City - | RS-3 | 16 NEW CITY | Unverified | - | |
| 20-17-119-010-0000 | 5725 S BISHOP ST | Owned by City - | RS-3 | 16 WEST ENGLEWOOD | Unverified | - | |
| 20-17-329-036-0000 | 1334 W 63RD ST | Owned by City - | PD 911 | 16 WEST ENGLEWOOD | Partially Verified | - | |
| 20-20-110-033-0000 | 6426 S BISHOP ST | Owned by City - | RS-3 | 16 WEST ENGLEWOOD | Unverified | - | |
| 20-17-401-037-0000 | 5932 S ABERDEEN ST | Owned by City - | RS-3 | 16 ENGLEWOOD | Unverified | - | |
| 20-18-214-013-0000 | 5633 S PAULINA ST | Owned by City - | RS-3 | 16 WEST ENGLEWOOD | Unverified | - | |
| 20-17-314-030-0000 | 6026 S ELIZABETH ST | Owned by City - | RS-3 | 16 WEST ENGLEWOOD | Unverified | - | |
| 20-07-402-018-0000 | 5135 S WOLCOTT AVE | Owned by City - | RS-3 | 16 NEW CITY | Unverified | - | |
| 20-20-210-039-0000 | 6444 S CARPENTER ST | Owned by City - | RS-3 | 16 ENGLEWOOD | Partially Verified | - | |
| 20-17-419-001-0000 | 1023 W 61ST ST | Owned by City - | RS-3 | 16 ENGLEWOOD | Partially Verified | | - |
| 20-20-115-002-0000 | 6503 S BISHOP ST | Owned by City - | RS-3 | 16 WEST ENGLEWOOD | Unverified | - | |
| 20-20-209-041-0000 | 6450 S ABERDEEN ST | Owned by City - | RS-3 | 16 ENGLEWOOD | Unverified | - | |
| 20-20-201-017-0000 | 6335 S MAY ST | Owned by City - | RS-3 | 16 ENGLEWOOD | Unverified | - | |
| 20-17-209-042-0000 | 5648 S ABERDEEN ST | Owned by City - | RS-3 | 16 ENGLEWOOD | Unverified | - | |
| 20-07-423-027-0000 | 5306 S ASHLAND AVE | Owned by City - | C1-2 | 16 NEW CITY | Unverified | - | |
| 20-17-219-042-0000 | 5748 S MORGAN ST | Owned by City - | RS-3 | 16 ENGLEWOOD | Partially Verified | - | |
| 20-07-416-025-0000 | 5304 S WINCHESTER AVE | Owned by City - | RS-3 | 16 NEW CITY | Unverified | - | |
| 20-07-431-009-0000 | 5421 S MARSHFIELD AVE | Owned by City - | RS-3 | 16 NEW CITY | Unverified | - | |
| 20-08-309-016-0000 | 5243 S JUSTINE ST | Owned by City - | RS-3 | 16 NEW CITY | Unverified | - | |
| 20-17-226-013-0000 | 5837 S ABERDEEN ST | Owned by City - | RS-3 | 16 ENGLEWOOD | Unverified | - | |
| 20-07-417-046-0000 | 5352 S WOLCOTT AVE | Owned by City - | RS-3 | 16 NEW CITY | Unverified | - | |
| 20-07-400-036-0000 | 5146 S WINCHESTER AVE | Owned by City - | RS-3 | 16 NEW CITY | Unverified | - | |
| 20-20-111-023-0000 | 6457 S BISHOP ST | Owned by City - | RS-3 | 16 WEST ENGLEWOOD | Partially Verified | - | |
| 20-20-201-002-0000 | 1123 W 63RD ST | Owned by City - | C1-2 | 16 ENGLEWOOD | Unverified | - | |
| 20-17-210-023-0000 | 1048 W 57TH ST | Owned by City - | RS-3 | 16 ENGLEWOOD | Unverified | - | |
| 20-17-408-032-0000 | 6032 S MAY ST | Owned by City - | RS-3 | 16 ENGLEWOOD | Partially Verified | - | |
| 20-17-118-025-0000 | 5704 S BISHOP ST | Owned by City - | RS-3 | 16 WEST ENGLEWOOD | Partially Verified | - | |
| 20-07-402-027-0000 | 5157 S WOLCOTT AVE | Owned by City - | RS-3 | 16 NEW CITY | Unverified | - | |
| 20-17-400-007-0000 | 1141 W 59TH ST | Owned by City - | B3-1 | 16 ENGLEWOOD | Unverified | - | |
| 20-17-218-025-0000 | 5702 S CARPENTER ST | Owned by City - | RS-3 | 16 ENGLEWOOD | Partially Verified | - | |
| 20-07-404-036-0000 | 5132 S HERMITAGE AVE | Owned by City - | RS-3 | 16 NEW CITY | Unverified | - | |
| 20-17-227-013-0000 | 5839 S CARPENTER ST | Owned by City - | RS-3 | 16 ENGLEWOOD | Partially Verified | - | |
| 20-17-312-044-0000 | 1336 W 61ST ST | Owned by City - | RS-3 | 16 WEST ENGLEWOOD | Unverified | - | |
| 20-17-423-046-0000 | 6126 S HALSTED ST | Owned by City - | B2-2 | 16 ENGLEWOOD | Unverified | - | |
| 20-17-400-029-0000 | 5918 S MAY ST | Owned by City - | RS-3 | 16 ENGLEWOOD | Partially Verified | - | |
| 20-17-100-013-0000 | 5543 S ASHLAND AVE | Owned by City - | B3-2 | 16 WEST ENGLEWOOD | Partially Verified | - | |
| | | | | | | | |

| 20-19-127-016-0000 | 6639 S HAMILTON AVE | Owned by City - | RS-3 | 16 WEST ENGLEWOOD | Unverified | - | - |
|------------------------------------------|-----------------------------------------|------------------------------------|----------------|-------------------------------------|------------------------------------------|---|---|
| 20-08-301-005-0000 | 1509 W 51ST ST | Owned by City - | B3-2 | 16 NEW CITY | Partially Verified | - | - |
| 20-20-102-037-0000 | 6340 S BISHOP ST | Owned by City - | RS-3 | 16 WEST ENGLEWOOD | Unverified | - | - |
| 20-20-401-006-0000 | 6713 S MAY ST | Owned by City - | RS-3 | 16 ENGLEWOOD | Unverified | - | - |
| 20-07-410-029-0000 | 5218 S HONORE ST | Owned by City - | RS-3 | 16 NEW CITY | Unverified | - | - |
| 20-19-116-003-0000 | 6507 S CLAREMONT AVE | Owned by City - | RS-2 | 16 CHICAGO LAWN | Unverified | - | - |
| 20-07-424-026-0000 | 5422 S WINCHESTER AVE | Owned by City - | RS-3 | 16 NEW CITY | Unverified | - | - |
| 20-20-200-029-0000 20-17-125-006-0000 | 6326 S MAY ST 5815 S JUSTINE ST | Owned by City - Owned by City - | RS-3 RS-3 | 16 ENGLEWOOD 16 WEST ENGLEWOOD | Partially Verified Partially Verified | - | - |
| 20-07-401-030-0000 | 5116 S WOLCOTT AVE | Owned by City - | RS-3 | 16 NEW CITY | Unverified | - | - |
| 20-07-401-030-0000 | 5350 S WOLCOTT AVE | Owned by City - | RS-3 | 16 NEW CITY | Unverified | - | - |
| 20-17-211-035-0000 | 5630 S MORGAN ST | Owned by City - | RS-3 | 16 ENGLEWOOD | Unverified | _ | _ |
| 20-18-431-010-0000 | 6227 S MARSHFIELD AVE | Owned by City - | RS-3 | 16 WEST ENGLEWOOD | Unverified | - | - |
| 20-20-210-024-0000 | 6408 S CARPENTER ST | Owned by City - | RS-3 | 16 ENGLEWOOD | Unverified | - | - |
| 20-17-124-023-0000 | 5814 S JUSTINE ST | Owned by City - | RS-3 | 16 WEST ENGLEWOOD | Unverified | - | - |
| 20-20-102-015-0000 | 6331 S LAFLIN ST | Owned by City - | RS-3 | 16 WEST ENGLEWOOD | Unverified | - | - |
| 20-17-226-020-0000 | 5806 S CARPENTER ST | Owned by City - | RS-3 | 16 ENGLEWOOD | Unverified | - | - |
| 20-20-201-029-0000 | 6320 S ABERDEEN ST | Owned by City - | RS-3 | 16 ENGLEWOOD | Partially Verified | - | - |
| 20-19-400-028-0000 | 6714 S WINCHESTER AVE | Owned by City - | RS-3 | 16 WEST ENGLEWOOD | Unverified | - | - |
| 20-08-309-003-0000 | 5215 S JUSTINE ST | Owned by City - | RS-3 | 16 NEW CITY | Unverified | - | - |
| 20-20-201-013-0000 | 6325 S MAY ST | Owned by City - | RS-3 | 16 ENGLEWOOD | Unverified | - | - |
| 20-17-416-044-0000 | 6105 S RACINE AVE | Owned by City - | RS-3 | 16 ENGLEWOOD | Partially Verified | - | - |
| 20-17-100-022-0000 20-19-406-016-0000 | 5540 S JUSTINE ST 6730 S PAULINA ST | Owned by City - Owned by City - | RS-3 PD 920 | 16 WEST ENGLEWOOD 16 WEST ENGLEWOOD | Unverified Partially Verified | - | - |
| 20-20-316-019-0000 | 6943 S ASHLAND AVE | Owned by City - | RS-2 | 16 WEST ENGLEWOOD | Unverified | | - |
| 20-17-125-016-0000 | 5802 S LAFLIN ST | Owned by City - | RS-3 | 16 WEST ENGLEWOOD | Partially Verified | - | |
| 20-17-217-053-0000 | 5729 S MAY ST | Owned by City - | RS-3 | 16 ENGLEWOOD | Unverified | - | _ |
| 20-19-313-015-0000 | 6841 S BELL AVE | Owned by City - | M1-1 | 16 CHICAGO LAWN | Unverified | - | - |
| 20-20-104-004-0000 | 1333 W 63RD ST | Owned by City - | PD 911 | 16 WEST ENGLEWOOD | Unverified | - | - |
| 20-17-400-002-0000 | 1153 W 59TH ST | Owned by City - | B3-1 | 16 ENGLEWOOD | Unverified | - | - |
| 20-17-113-007-0000 | 5617 S ADA ST | Owned by City - | RS-3 | 16 WEST ENGLEWOOD | Unverified | - | - |
| 20-17-203-006-0000 | 1005 W GARFIELD BLVD | Owned by City - | RT-4 | 16 ENGLEWOOD | Unverified | - | - |
| 20-20-402-013-0000 | 6733 S ABERDEEN ST | Owned by City - | RS-3 | 16 ENGLEWOOD | Unverified | - | - |
| 20-20-410-019-0000 | 6847 S ABERDEEN ST | Owned by City - | RS-3 | 16 ENGLEWOOD | Partially Verified | - | - |
| 20-19-107-043-0000 | 6321 S SEELEY AVE | Owned by City - | RS-3 | 16 WEST ENGLEWOOD | Unverified | - | - |
| 20-17-116-027-0000 | 5718 S JUSTINE ST | Owned by City - | RS-3 | 16 WEST ENGLEWOOD | Partially Verified | - | - |
| 20-17-114-017-0000 | 5641 S THROOP ST | Owned by City - | RS-3 | 16 WEST ENGLEWOOD | Unverified | - | - |
| 20-20-410-029-0000 | 6828 S CARPENTER ST | Owned by City - | RS-3 | 16 ENGLEWOOD | Unverified | - | - |
| 20-18-222-019-0000 | 5749 S PAULINA ST | Owned by City - | RS-3 | 16 WEST ENGLEWOOD | Partially Verified | - | - |
| 20-17-119-040-0000 20-08-317-010-0000 | 5738 S LOOMIS BLVD 5425 S JUSTINE ST | Owned by City - | RS-3 RS-3 | 16 WEST ENGLEWOOD 16 NEW CITY | Unverified Unverified | - | - |
| 20-20-101-014-0000 | 6329 S JUSTINE ST | Owned by City - Owned by City - | RS-3 | 16 WEST ENGLEWOOD | Unverified | | - |
| 20-20-202-037-0000 | 6354 S CARPENTER ST | Owned by City - | RS-3 | 16 ENGLEWOOD | Unverified | - | |
| 20-07-417-047-0000 | 5354 S WOLCOTT AVE | Owned by City - | RS-3 | 16 NEW CITY | Unverified | - | _ |
| 20-17-114-027-0000 | 5604 S ELIZABETH ST | Owned by City - | RS-3 | 16 WEST ENGLEWOOD | Partially Verified | _ | _ |
| 20-17-418-020-0000 | 6141 S ABERDEEN ST | Owned by City - | RS-3 | 16 ENGLEWOOD | Unverified | - | - |
| 20-17-312-032-0000 | 6034 S ADA ST | Owned by City - | RS-3 | 16 WEST ENGLEWOOD | Unverified | - | - |
| 20-07-305-010-0000 | 5158 S HOYNE AVE | Owned by City - | RS-3 | 16 NEW CITY | Unverified | - | - |
| 20-07-417-022-0000 | 5353 S WINCHESTER AVE | Owned by City - | RS-3 | 16 NEW CITY | Unverified | - | - |
| 20-17-321-038-0000 | 6130 S THROOP ST | Owned by City - | RS-3 | 16 WEST ENGLEWOOD | Unverified | - | - |
| 20-08-300-027-0000 | 5116 S JUSTINE ST | Owned by City - | RS-3 | 16 NEW CITY | Unverified | - | - |
| 20-20-309-024-0000 | 6812 S LAFLIN ST | Owned by City - | RS-3 | 16 WEST ENGLEWOOD | Partially Verified | - | - |
| 20-18-416-002-0000 | 6105 S DAMEN AVE | Owned by City - | RS-3 | 16 WEST ENGLEWOOD | Unverified | - | - |
| 20-20-217-015-0000 | 6535 S MAY ST | Owned by City - | RS-3 | 16 ENGLEWOOD | Unverified | - | - |
| 20-17-210-042-0000 | 1040 W 57TH ST | Owned by City - | RS-3 | 16 ENGLEWOOD | Unverified | - | - |
| 20-17-114-020-0000 20-20-315-015-0000 | 5649 S THROOP ST 6837 S RACINE AVE | Owned by City - Owned by City - | RS-3 B1-1 | 16 WEST ENGLEWOOD 16 ENGLEWOOD | Unverified Partially Verified | - | - |
| 20-17-127-003-0000 | 5805 S BISHOP ST | Owned by City - | RS-3 | 16 WEST ENGLEWOOD | Unverified | - | - |
| 20-17-108-029-0000 | 5618 S JUSTINE ST | Owned by City - | RS-3 | 16 WEST ENGLEWOOD | Unverified | - | _ |
| 20-17-302-001-0000 | 5901 S LAFLIN ST | Owned by City - | C1-1 | 16 WEST ENGLEWOOD | Unverified | _ | _ |
| 20-17-418-041-0000 | 6150 S CARPENTER ST | Owned by City - | RS-3 | 16 ENGLEWOOD | Unverified | - | - |
| 20-20-101-002-0000 | 1517 W 63RD ST | Owned by City - | B3-2 | 16 WEST ENGLEWOOD | Unverified | - | - |
| 20-07-308-076-0000 | 2022 W 52ND PL | Owned by City - | RS-3 | 16 NEW CITY | Unverified | - | - |
| 20-08-317-015-0000 | 5437 S JUSTINE ST | Owned by City - | RS-3 | 16 NEW CITY | Unverified | - | - |
| 20-20-402-014-0000 | 6735 S ABERDEEN ST | Owned by City - | RS-3 | 16 ENGLEWOOD | Unverified | - | - |
| 20-17-424-031-0000 | 6242 S MAY ST | Owned by City - | RS-3 | 16 ENGLEWOOD | Partially Verified | - | - |
| 20-17-118-003-0000 | 5707 S LAFLIN ST | Owned by City - | RS-3 | 16 WEST ENGLEWOOD | Unverified | - | - |
| 20-17-426-026-0000 | 6220 S CARPENTER ST | Owned by City - | RS-3 | 16 ENGLEWOOD | Partially Verified | - | - |
| 20-17-102-019-0000 20-17-202-010-0000 | 5539 S LAFLIN ST 5523 S ABERDEEN ST | Owned by City - Owned by City - | RS-3 RS-3 | 16 WEST ENGLEWOOD 16 ENGLEWOOD | Partially Verified Unverified | - | - |
| 20-17-202-010-0000 | 6800 S CARPENTER ST | Owned by City - Owned by City - | RS-3 | 16 ENGLEWOOD | Partially Verified | - | - |
| 20-17-124-030-0000 | 1542 W 59TH ST | Owned by City - | M1-1 | 16 WEST ENGLEWOOD | Unverified | - | _ |
| 20-07-401-035-0000 | 5128 S WOLCOTT AVE | Owned by City - | RS-3 | 16 NEW CITY | Unverified | _ | _ |
| 20-20-101-038-0000 | 6342 S LAFLIN ST | Owned by City - | RS-3 | 16 WEST ENGLEWOOD | Unverified | - | - |
| 20-17-302-002-0000 | 1445 W 59TH ST | Owned by City - | C1-1 | 16 WEST ENGLEWOOD | Unverified | = | - |
| 20-17-425-031-0000 | 6240 S ABERDEEN ST | Owned by City - | RS-3 | 16 ENGLEWOOD | Partially Verified | - | - |
| 20-07-402-026-0000 | 5155 S WOLCOTT AVE | Owned by City - | RS-3 | 16 NEW CITY | Unverified | - | - |
| 20-20-104-003-0000 | 1337 W 63RD ST | Owned by City - | PD 911 | 16 WEST ENGLEWOOD | Unverified | - | - |
| 20-17-118-006-0000 | 5715 S LAFLIN ST | Owned by City - | RS-3 | 16 WEST ENGLEWOOD | Unverified | - | - |
| 20-18-214-001-0000 | 5601 S PAULINA ST | Owned by City - | RS-3 | 16 WEST ENGLEWOOD | Unverified | - | - |
| 20-08-312-024-0000 | 5308 S JUSTINE ST | Owned by City - | RS-3 | 16 NEW CITY | Unverified | - | - |
| 20-17-220-001-0000 | 5701 S MORGAN ST | Owned by City - Owned by City - | RS-3 | 16 ENGLEWOOD | Partially Verified | - | - |
| 20-17-126-006-0000 20-20-113-033-0000 | 5813 S LAFLIN ST 6524 S LAFLIN ST | | RS-3 RS-3 | 16 WEST ENGLEWOOD 16 WEST ENGLEWOOD | Unverified Unverified | - | - |
| 20-20-113-033-0000 | 6713 S RACINE AVE | Owned by City - Owned by City - | R3-3 B3-1 | 16 ENGLEWOOD | Partially Verified | - | - |
| 20-17-400-042-0000 | 5948 S MAY ST | Owned by City - | RS-3 | 16 ENGLEWOOD | Unverified | _ | _ |
| 20-17-401-043-0000 | 5948 S ABERDEEN ST | Owned by City - | RS-3 | 16 ENGLEWOOD | Unverified | - | - |
| 20-20-211-023-0000 | 6500 S MAY ST | Owned by City - | RS-3 | 16 ENGLEWOOD | Unverified | - | - |
| 20-17-107-030-0000 | 5544 S RACINE AVE | Owned by City - | B1-1 | 16 WEST ENGLEWOOD | Partially Verified | - | - |
| 25-18-421-038-0000 | 1141 W 63RD ST | Owned by City - | C1-2 | 16 ENGLEWOOD | Partially Verified | - | - |
| 20-17-409-007-0000 | 6019 S MAY ST | Owned by City - | RS-3 | 16 ENGLEWOOD | Unverified | - | - |
| 20-18-408-047-0000 | 6058 S WINCHESTER AVE | Owned by City - | RS-3 | 16 WEST ENGLEWOOD | Unverified | Ē | - |
| 20-07-417-036-0000 | 5328 S WOLCOTT AVE | Owned by City - | RS-3 | 16 NEW CITY | Unverified | - | - |
| 20-18-431-002-0000 | 6205 S MARSHFIELD AVE | Owned by City - | RS-3 | 16 WEST ENGLEWOOD | Partially Verified | = | - |
| 20-20-110-012-0000 | 6431 S LAFLIN ST | Owned by City - | RS-3 RS-3 | 16 WEST ENGLEWOOD | Unverified | - | - |
| 20-17-408-044-0000 20-17-125-017-0000 | 1144 W 61ST ST 5808 S LAFLIN ST | Owned by City - Owned by City - | RS-3 RS-3 | 16 ENGLEWOOD 16 WEST ENGLEWOOD | Unverified Unverified | - | - |
| 20-17-125-017-0000 | 6000 S MORGAN ST | Owned by City - | RS-3 | 16 ENGLEWOOD | Unverified | - | |
| 20-17-411-024-0000 | 6645 S WESTERN AVE | Owned by City - | B1-2 | 16 CHICAGO LAWN | Unverified | - | |
| 20-07-410-030-0000 | 5220 S HONORE ST | Owned by City - | RS-3 | 16 NEW CITY | Unverified | - | - |
| 20-18-431-009-0000 | 6225 S MARSHFIELD AVE | Owned by City - | RS-3 | 16 WEST ENGLEWOOD | Unverified | - | - |
| | | | | | | | |
| | | | | | | | |

| 20.07.422.044.0000 | | | | | | | |
|-------------------------------------------------------------------------------------------------------------------------------------------------------------------------------------------------------------------------------------------------------------------------------------------------------------------------------------------------------------------------------------------------------------------------------------------------------------------------------------------------------------------------------------------------------------------------------------------------------------------------------------------------------------------------------------------------------------------------------------------------------------------------------------------------------------------------------------------------------------------|-------------------------------------------------------------------------------------------------------------------------------------------------------------------------------------------------------------------------------------------------------------------------------------------------------------------------------------------------------------------------------------------------------------------------------------------------------------------------------------------------------------------------------------------------------------------------------------------------------------------------------------------------------------------------------------------------------------------------------------------------------------------------------------|-----------------------------------------------------------------------------------------------------------------------------------------------------------------------------------------------------------------------------------------------------------------------------------------------------------------------------------------------------------------------------------------------------------------------------------------------------------------------------------------------------------------------------------------------------------------------------------------------------------------------------------------------------------------------------------------------------------------------------------------------------------------------------------------------------------------------------------------------------------|--------------------------------------------------------------|--------------------------------------------------------------------------------------------------------------------------------------------------------------------------------------------------------------------------------------------------------------------------------------------------------------------------------------------------------------------------------------------------------------------------------------------------------------------------------------------------------------------------------------------------------------------------------------------------------------------------------------------------------------------------------------------------------------------------------------------------------------------------------------------------------------------------------------------------------------------------------------------------------------------------------------------------------------------------------------------------------------------------------------------------------------------------------------------------------------------------------------------------------------------------------------------------------------------------------------------------------------------------------------------------------------------------------------------------------------------------------------------------------------------------------------------------------------------------------------------------------------------------------------------------------------------------------------------------------------------------------------------------------------------------------------------------------------------------------------------------------------------------------------------------------------------------------------------------------------------------------------------------------------------------------------------------------------------------------------------------------------------------------------------------------------------------------------------------------------------------------|---------------------------------------------------------------------------------------------------------------------------------------------------------------------------------------------------------------------------------------------------------------------------------------------------------------------------------------------------------------------------------------------------------------------------------------------------------------------------------------------------------------------------------------------------------------------------------------------------------------------------------------------------|----------------------------|-----------------------|
| 20-07-423-011-0000 | 5327 S MARSHFIELD AVE | Owned by City - | RS-3 | 16 NEW CITY | Unverified | - | - |
| 20-17-225-031-0000 | 1100 W 59TH ST | Owned by City - | RS-3 | 16 ENGLEWOOD | Partially Verified | - | - |
| 20-17-313-003-0000 | 6039 S ADA ST | Owned by City - | RS-3 | 16 WEST ENGLEWOOD | Unverified | - | - |
| 20-19-313-012-0000 | 6829 S BELL AVE | Owned by City - | M1-1 | 16 CHICAGO LAWN | Unverified | - | - |
| 20-07-415-010-0000 | 5227 S MARSHFIELD AVE | Owned by City - | RS-3 | 16 NEW CITY | Unverified | - | - |
| 20-07-409-001-0000 | 5201 S WINCHESTER AVE | Owned by City - | RS-3 | 16 NEW CITY | Unverified | - | - |
| 20-18-431-017-0000 20-07-409-008-0000 | 6245 S MARSHFIELD AVE | Owned by City - | RS-3 | 16 WEST ENGLEWOOD 16 NEW CITY | Unverified Unverified | - | - |
| 20-17-401-035-0000 | 5219 S WINCHESTER AVE 5926 S ABERDEEN ST | Owned by City - Owned by City - | RS-3 RS-3 | 16 ENGLEWOOD | Partially Verified | - | - |
| 20-17-401-033-0000 | 5650 S LOOMIS BLVD | Owned by City - | RS-3 | 16 WEST ENGLEWOOD | Unverified | - | - |
| 20-20-210-044-0000 | 6457 S ABERDEEN ST | Owned by City - | RS-3 | 16 ENGLEWOOD | Unverified | _ | _ |
| 20-19-112-030-0000 | 6418 S HOYNE AVE | Owned by City - | RS-3 | 16 WEST ENGLEWOOD | Partially Verified | - | - |
| 20-18-215-032-0000 | 5628 S ASHLAND AVE | Owned by City - | B3-2 | 16 WEST ENGLEWOOD | Unverified | - | - |
| 20-07-403-013-0000 | 5119 S HONORE ST | Owned by City - | RS-3 | 16 NEW CITY | Unverified | - | - |
| 20-07-418-027-0000 | 5308 S HONORE ST | Owned by City - | RS-3 | 16 NEW CITY | Unverified | - | - |
| 20-07-425-037-0000 | 5444 S WOLCOTT AVE | Owned by City - | RT-4 | 16 NEW CITY | Partially Verified | - | - |
| 20-08-300-029-0000 20-20-309-008-0000 | 5120 S JUSTINE ST 6819 S JUSTINE ST | Owned by City - Owned by City - | RS-3 RS-3 | 16 NEW CITY 16 WEST ENGLEWOOD | Unverified Unverified | - | - |
| 20-17-401-045-0000 | 5952 S ABERDEEN ST | Owned by City - | RS-3 | 16 ENGLEWOOD | Unverified | - | _ |
| 20-17-224-020-0000 | 5840 S MAY ST | Owned by City - | M1-1 | 16 ENGLEWOOD | Unverified | - | - |
| 20-08-308-038-0000 | 5248 S JUSTINE ST | Owned by City - | RS-3 | 16 NEW CITY | Unverified | - | - |
| 20-19-313-018-0000 | 2210 W 69TH ST | Owned by City - | M1-1 | 16 CHICAGO LAWN | Unverified | - | - |
| 20-17-227-020-0000 | 5814 S MORGAN ST | Owned by City - | RS-3 | 16 ENGLEWOOD | Unverified | - | - |
| 20-17-418-022-0000 | 6147 S ABERDEEN ST | Owned by City - | RS-3 | 16 ENGLEWOOD | Partially Verified | - | - |
| 20-19-313-008-0000 20-17-210-014-0000 | 6819 S BELL AVE 5635 S ABERDEEN ST | Owned by City - | M1-1 RS-3 | 16 CHICAGO LAWN 16 ENGLEWOOD | Unverified Unverified | - | - |
| 20-17-229-032-0000 | 906 W 59TH ST | Owned by City - Owned by City - | B3-1 | 16 ENGLEWOOD | Unverified | - | - |
| 20-17-403-016-0000 | 5933 S CARPENTER ST | Owned by City - | RS-3 | 16 ENGLEWOOD | Unverified | _ | _ |
| 20-20-211-010-0000 | 6422 S CARPENTER ST | Owned by City - | RS-3 | 16 ENGLEWOOD | Partially Verified | - | - |
| 20-17-224-031-0000 | 5807 S RACINE AVE | Owned by City - | M1-1 | 16 ENGLEWOOD | Unverified | - | - |
| 20-20-317-017-0000 | 6935 S JUSTINE ST | Owned by City - | RS-3 | 16 WEST ENGLEWOOD | Unverified | - | - |
| 20-20-217-007-0000 | 6517 S MAY ST | Owned by City - | RS-3 | 16 ENGLEWOOD | Unverified | - | - |
| 20-18-214-030-0000 | 5616 S MARSHFIELD AVE | Owned by City - | RS-3 | 16 WEST ENGLEWOOD | Unverified | - | - |
| 20-17-109-027-0000 | 5610 S LAFLIN ST | Owned by City - | RS-3 | 16 WEST ENGLEWOOD | Partially Verified | - | - |
| 20-07-400-028-0000 20-19-106-022-0000 | 5126 S WINCHESTER AVE 6343 S HOYNE AVE | Owned by City - Owned by City - | RS-3 RS-3 | 16 NEW CITY 16 WEST ENGLEWOOD | Unverified Partially Verified | - | - |
| 20-07-431-019-0000 | 1624 W GARFIELD BLVD | Owned by City - | B3-2 | 16 NEW CITY | Unverified | - | - |
| 20-07-408-050-0000 | 5259 S DAMEN AVE | Owned by City - | RS-3 | 16 NEW CITY | Unverified | _ | _ |
| 20-07-323-001-0000 | 5401 S SEELEY AVE | Owned by City - | RS-3 | 16 NEW CITY | Unverified | - | - |
| 20-20-202-014-0000 | 6333 S ABERDEEN ST | Owned by City - | RS-3 | 16 ENGLEWOOD | Unverified | - | - |
| 20-17-418-004-0000 | 1049 W 61ST ST | Owned by City - | RS-3 | 16 ENGLEWOOD | Partially Verified | - | - |
| 20-20-115-005-0000 | 6509 S BISHOP ST | Owned by City - | RS-3 | 16 WEST ENGLEWOOD | Unverified | - | - |
| 20-17-101-024-0000 | 5526 S LAFLIN ST | Owned by City - | RS-3 | 16 WEST ENGLEWOOD | Partially Verified | - | - |
| 20-07-409-025-0000 20-19-114-016-0000 | 5202 S WOLCOTT AVE 6443 S SEELEY AVE | Owned by City - Owned by City - | RS-3 RS-3 | 16 NEW CITY 16 WEST ENGLEWOOD | Unverified Unverified | - | - |
| 20-17-211-019-0000 | 1024 W 57TH ST | Owned by City - | RS-3 | 16 ENGLEWOOD | Partially Verified | - | - |
| 20-20-301-012-0000 | 6719 S JUSTINE ST | Owned by City - | RS-3 | 16 WEST ENGLEWOOD | Unverified | - | _ |
| 20-17-312-043-0000 | 1338 W 61ST ST | Owned by City - | RS-3 | 16 WEST ENGLEWOOD | Unverified | - | - |
| 20-20-100-039-0000 | 6306 S JUSTINE ST | Owned by City - | B3-2 | 16 WEST ENGLEWOOD | Partially Verified | - | - |
| 20-20-317-024-0000 | 6953 S JUSTINE ST | Owned by City - | RS-3 | 16 WEST ENGLEWOOD | Unverified | - | - |
| 20-20-210-022-0000 | 6402 S CARPENTER ST | Owned by City - | RS-3 | 16 ENGLEWOOD | Unverified | - | - |
| 20-17-424-013-0000 20-20-301-002-0000 | 6245 S RACINE AVE 1519 W MARQUETTE RD | Owned by City - Owned by City - | C1-1 RS-3 | 16 ENGLEWOOD 16 WEST ENGLEWOOD | Unverified Partially Verified | - | - |
| 20-20-301-002-0000 | 6802 S JUSTINE ST | Owned by City - | RS-3 | 16 WEST ENGLEWOOD | Unverified | - | - |
| 20-17-109-028-0000 | 5612 S LAFLIN ST | Owned by City - | RS-3 | 16 WEST ENGLEWOOD | Unverified | _ | _ |
| 20-17-100-014-0000 | 5516 S JUSTINE ST | Owned by City - | RS-3 | 16 WEST ENGLEWOOD | Partially Verified | - | - |
| 20-07-407-027-0000 | 5120 S ASHLAND AVE | Owned by City - | B3-2 | 16 NEW CITY | Unverified | - | - |
| 20-17-230-026-0000 | 856 W 59TH ST | Owned by City - | C1-1 | 16 ENGLEWOOD | Unverified | - | - |
| 20-17-224-025-0000 | 1148 W 59TH ST | Owned by City - | C1-1 | 16 ENGLEWOOD | Partially Verified | - | - |
| 20-17-301-009-0000 20-08-301-012-0000 | 1505 W 59TH ST | Owned by City - | B3-1 | 16 WEST ENGLEWOOD | Unverified | - | - |
| 20-08-301-012-0000 | 5117 S JUSTINE ST 5524 S BISHOP ST | Owned by City - Owned by City - | RS-3 RS-3 | 16 NEW CITY 16 WEST ENGLEWOOD | Unverified Unverified | - | - |
| 20-17-200-005-0000 | 1145 W GARFIELD BLVD | Owned by City - | B3-2 | 16 ENGLEWOOD | Unverified | - | _ |
| 20-07-306-023-0000 | 5140 S DAMEN AVE | Owned by City - | B3-1 | 16 NEW CITY | Unverified | - | - |
| 20-07-409-047-0000 | 5258 S WOLCOTT AVE | Owned by City - | RS-3 | 16 NEW CITY | Unverified | - | - |
| 20-20-110-027-0000 | 6410 S BISHOP ST | Owned by City - | RS-3 | 16 WEST ENGLEWOOD | Unverified | - | - |
| 20-20-303-011-0000 | 6717 S BISHOP ST | Owned by City - | RS-3 | 16 WEST ENGLEWOOD | Partially Verified | - | - |
| 20-19-313-014-0000 | 6833 S BELL AVE | Owned by City - | M1-1 | 16 CHICAGO LAWN | Unverified | | |
| 20-17-217-028-0000 | | | | AC ENCLEWOOD | University and | - | - |
| 20-07-410-002-0000 | 5702 S ABERDEEN ST | Owned by City - | RS-3 | 16 ENGLEWOOD | Unverified | - - | - |
| 20-07-410-002-0000 20-20-217-032-0000 | 5203 S WOLCOTT AVE | Owned by City - | RS-3 | 16 NEW CITY | Unverified | - - - | - |
| 20-07-410-002-0000 20-20-217-032-0000 20-20-201-035-0000 | | | | | | - | - |
| 20-20-217-032-0000 | 5203 S WOLCOTT AVE 6520 S ABERDEEN ST 6338 S ABERDEEN ST 6528 S ABERDEEN ST | Owned by City - Owned by City - | RS-3 RS-3 | 16 NEW CITY 16 ENGLEWOOD | Unverified Unverified | - - - - | |
| 20-20-217-032-0000 20-20-201-035-0000 20-20-217-035-0000 20-20-108-034-0000 | 5203 S WOLCOTT AVE 6520 S ABERDEEN ST 6338 S ABERDEEN ST 6528 S ABERDEEN ST 6428 S JUSTINE ST | Owned by City - | RS-3 RS-3 RS-3 RS-3 | 16 NEW CITY 16 ENGLEWOOD 16 ENGLEWOOD 16 ENGLEWOOD 16 WEST ENGLEWOOD | Unverified Unverified Unverified Unverified Unverified | - - - - - - | |
| 20-20-217-032-0000 20-20-201-035-0000 20-20-217-035-0000 20-20-108-034-0000 20-17-110-017-0000 | 5203 S WOLCOTT AVE 6520 S ABERDEEN ST 6338 S ABERDEEN ST 6528 S ABERDEEN ST 6428 S JUSTINE ST 5641 S LAFLIN ST | Owned by City - | RS-3 RS-3 RS-3 RS-3 RS-3 | 16 NEW CITY 16 ENGLEWOOD 16 ENGLEWOOD 16 ENGLEWOOD 16 WEST ENGLEWOOD 16 WEST ENGLEWOOD | Unverified Unverified Unverified Unverified Unverified Unverified | | |
| 20-20-217-032-0000 20-20-201-035-0000 20-20-217-035-0000 20-20-108-034-0000 20-17-110-017-0000 20-08-317-013-0000 | 5203 S WOLCOTT AVE 6520 S ABERDEEN ST 6338 S ABERDEEN ST 6528 S ABERDEEN ST 6428 S JUSTINE ST 5641 S LAFLIN ST 5431 S JUSTINE ST | Owned by City - | RS-3 RS-3 RS-3 RS-3 RS-3 RS-3 | 16 NEW CITY 16 ENGLEWOOD 16 ENGLEWOOD 16 ENGLEWOOD 16 WEST ENGLEWOOD 16 WEST ENGLEWOOD 16 WEST ENGLEWOOD | Unverified Unverified Unverified Unverified Unverified Unverified Unverified Unverified | | |
| 20-20-217-032-0000 20-20-201-035-0000 20-20-217-035-0000 20-20-108-034-0000 20-17-110-017-0000 20-08-317-013-0000 20-17-117-005-0000 | 5203 S WOLCOTT AVE 6520 S ABERDEEN ST 6338 S ABERDEEN ST 6528 S ABERDEEN ST 6428 S JUSTINE ST 5641 S LAFLIN ST 5431 S JUSTINE ST 5713 S JUSTINE ST | Owned by City - | RS-3 RS-3 RS-3 RS-3 RS-3 RS-3 RS-3 | 16 NEW CITY 16 ENGLEWOOD 16 ENGLEWOOD 16 ENGLEWOOD 16 WEST ENGLEWOOD 16 WEST ENGLEWOOD 16 NEW CITY 16 WEST ENGLEWOOD | Unverified Unverified Unverified Unverified Unverified Unverified Unverified Unverified | | |
| 20-20-217-032-0000 20-20-201-035-0000 20-20-217-035-0000 20-20-108-034-0000 20-17-110-017-0000 20-08-317-013-0000 20-17-117-005-0000 20-18-431-006-0000 | 5203 S WOLCOTT AVE 6520 S ABERDEEN ST 6338 S ABERDEEN ST 6528 S ABERDEEN ST 6428 S JUSTINE ST 5641 S LAFLIN ST 5431 S JUSTINE ST 5713 S JUSTINE ST 6217 S MARSHFIELD AVE | Owned by City | RS-3 RS-3 RS-3 RS-3 RS-3 RS-3 RS-3 RS-3 | 16 NEW CITY 16 ENGLEWOOD 16 ENGLEWOOD 16 ENGLEWOOD 16 WEST ENGLEWOOD 16 WEST ENGLEWOOD 16 NEW CITY 16 WEST ENGLEWOOD 16 THE CITY 16 WEST ENGLEWOOD | Unverified | | |
| 20-20-217-032-0000 20-20-201-035-0000 20-20-127-035-0000 20-20-108-034-0000 20-17-110-017-0000 20-08-317-013-0000 20-17-417-005-0000 20-18-431-006-0000 20-18-431-006-0000 | 5203 S WOLCOTT AVE 6520 S ABERDEEN ST 6338 S ABERDEEN ST 6528 S ABERDEEN ST 6428 S JUSTINE ST 5641 S LAFLIN ST 5431 S JUSTINE ST 5713 S JUSTINE ST | Owned by City | RS-3 RS-3 RS-3 RS-3 RS-3 RS-3 RS-3 | 16 NEW CITY 16 ENGLEWOOD 16 ENGLEWOOD 16 ENGLEWOOD 16 WEST ENGLEWOOD 16 WEST ENGLEWOOD 16 NEW CITY 16 WEST ENGLEWOOD 16 WEST ENGLEWOOD 16 WEST ENGLEWOOD 16 ENGLEWOOD | Unverified Unverified Unverified Unverified Unverified Unverified Unverified Unverified | | - |
| 20-20-217-032-0000 20-20-201-035-0000 20-20-217-035-0000 20-20-108-034-0000 20-17-110-017-0000 20-08-317-013-0000 20-17-117-005-0000 20-18-431-006-0000 | 5203 S WOLCOTT AVE 6520 S ABERDEEN ST 6338 S ABERDEEN ST 6528 S ABERDEEN ST 6428 S JUSTINE ST 5641 S LAFLIN ST 5431 S JUSTINE ST 5713 S JUSTINE ST 6217 S MARSHFIELD AVE 6038 S MAY ST | Owned by City | RS-3 RS-3 RS-3 RS-3 RS-3 RS-3 RS-3 RS-3 | 16 NEW CITY 16 ENGLEWOOD 16 ENGLEWOOD 16 ENGLEWOOD 16 WEST ENGLEWOOD 16 WEST ENGLEWOOD 16 NEW CITY 16 WEST ENGLEWOOD 16 THE CITY 16 WEST ENGLEWOOD | Unverified Partially Verified | | - |
| 20-20-217-032-0000 20-20-201-035-0000 20-20-127-035-0000 20-20-117-035-0000 20-17-110-017-0000 20-08-317-013-0000 20-17-117-005-0000 20-18-431-006-0000 20-18-498-035-0000 20-19-106-026-0000 20-17-316-041-0000 20-17-316-041-0000 20-17-316-047-0000 | 5203 S WOLCOTT AVE 6520 S ABERDEEN ST 6338 S ABERDEEN ST 6528 S ABERDEEN ST 6428 S JUSTINE ST 5641 S LAFLIN ST 5431 S JUSTINE ST 5713 S JUSTINE ST 6217 S MARSHFIELD AVE 6038 S MAY ST 6353 S HOYNE AVE | Owned by City | RS-3 RS-3 RS-3 RS-3 RS-3 RS-3 RS-3 RS-3 | 16 NEW CITY 16 ENGLEWOOD 16 ENGLEWOOD 16 ENGLEWOOD 16 WEST ENGLEWOOD 16 WEST ENGLEWOOD 16 NEW CITY 16 WEST ENGLEWOOD 16 WEST ENGLEWOOD 16 ENGLEWOOD 16 ENGLEWOOD 16 WEST ENGLEWOOD 16 WEST ENGLEWOOD 16 WEST ENGLEWOOD 16 ENGLEWOOD | Unverified Unverified Unverified Unverified Unverified Unverified Unverified Unverified Unverified Partially Verified Partially Verified Partially Verified Partially Verified | | - |
| 20-20-217-032-0000 20-20-201-035-0000 20-20-17-035-0000 20-20-17-035-0000 20-17-110-017-0000 20-18-317-013-0000 20-17-117-005-0000 20-18-431-006-0000 20-18-431-006-0000 20-17-316-041-0000 20-17-316-041-0000 20-17-316-027-0000 20-19-313-019-0000 | 5203 S WOLCOTT AVE 6520 S ABERDEEN ST 6338 S ABERDEEN ST 6528 S ABERDEEN ST 6428 S JUSTINE ST 5641 S LAFLIN ST 5431 S JUSTINE ST 5713 S JUSTINE ST 6217 S MARSHIELD AVE 6038 S MAY ST 6353 S HOYNE AVE 1542 W 62ND ST 6118 S MAY ST 2208 W 69TH ST | Owned by City | RS-3 RS-3 RS-3 RS-3 RS-3 RS-3 RS-3 RS-3 | 16 NEW CITY 16 ENGLEWOOD 16 ENGLEWOOD 16 WEST ENGLEWOOD 16 CHICAGO LAWN | Unverified Unverified Unverified Unverified Unverified Unverified Unverified Unverified Unverified Partially Verified Partially Verified Partially Verified Unverified Unverified Unverified Unverified Unverified Unverified | | - |
| 20-20-217-032-0000 20-20-201-035-0000 20-20-17-035-0000 20-20-17-035-0000 20-17-110-017-0000 20-18-317-013-0000 20-17-117-005-0000 20-18-431-006-0000 20-17-408-035-0000 20-17-316-041-0000 20-17-416-027-0000 20-17-416-027-0000 20-17-312-005-0000 | 5203 S WOLCOTT AVE 6520 S ABERDEEN ST 6338 S ABERDEEN ST 6528 S ABERDEEN ST 6428 S JUSTINE ST 5641 S LAFLIN ST 5431 S JUSTINE ST 5731 S JUSTINE ST 67217 S MARSHFIELD AVE 6038 S MAY ST 6353 S HOYNE AVE 1542 W 62MD ST 6118 S MAY ST 5228 W 69TH ST 5224 S DAMEN AVE | Owned by City | RS-3 RS-3 RS-3 RS-3 RS-3 RS-3 RS-3 RS-3 | 16 NEW CITY 16 ENGLEWOOD 16 ENGLEWOOD 16 ENGLEWOOD 16 WEST ENGLEWOOD 16 WEST ENGLEWOOD 16 NEW CITY 16 WEST ENGLEWOOD 16 ENGLEWOOD 16 ENGLEWOOD 16 ENGLEWOOD 16 WEST ENGLEWOOD 16 WEST ENGLEWOOD 16 WEST ENGLEWOOD 16 ENGLEWOOD 16 ENGLEWOOD 16 ENGLEWOOD 16 ENGLEWOOD 16 ENGLEWOOD 16 CHICAGO LAWN 16 NEW CITY | Unverified Unverified Unverified Unverified Unverified Unverified Unverified Unverified Unverified Partially Verified Partially Verified Partially Verified Partially Verified Unverified Unverified Unverified Unverified Unverified Unverified | | - - - - - |
| 20-20-217-032-0000 20-20-201-035-0000 20-20-127-035-0000 20-20-17-035-0000 20-17-110-017-0000 20-18-317-013-0000 20-18-431-006-0000 20-18-431-006-0000 20-18-431-006-0000 20-18-408-035-0000 20-19-106-026-0000 20-17-316-041-0000 20-17-316-041-0000 20-17-316-041-0000 20-17-316-041-0000 20-17-316-041-0000 20-17-318-042-0000 | 5203 S WOLCOTT AVE 6520 S ABERDEEN ST 6528 S ABERDEEN ST 6528 S ABERDEEN ST 6528 S ABERDEEN ST 6542 S LAFLIN ST 5431 S JUSTINE ST 5713 S JUSTINE ST 6713 S JUSTINE ST 6217 S MARSHFIELD AVE 6038 S MAY ST 6335 S HOYNE AVE 1542 W 620N ST 6118 S MAY ST 2208 W 69TH ST 2234 S DAMEN AVE 5346 S HONORE ST | Owned by City | RS-3 RS-3 RS-3 RS-3 RS-3 RS-3 RS-3 RS-3 | 16 NEW CITY 16 ENGLEWOOD 16 ENGLEWOOD 16 ENGLEWOOD 16 WEST ENGLEWOOD 16 WEST ENGLEWOOD 16 NEW CITY 16 WEST ENGLEWOOD 16 WEST ENGLEWOOD 16 WEST ENGLEWOOD 16 WEST ENGLEWOOD 16 ENGLEWOOD 16 WEST ENGLEWOOD 16 NEW CITY | Unverified Unverified Unverified Unverified Unverified Unverified Unverified Unverified Unverified Partially Verified Partially Verified Partially Verified Unverified Unverified Unverified Unverified Unverified Unverified | | - |
| 20-20-217-032-0000 20-20-201-035-0000 20-20-17-035-0000 20-20-17-035-0000 20-17-110-017-0000 20-18-431-013-0000 20-17-117-005-0000 20-18-431-006-0000 20-17-408-035-0000 20-19-106-026-0000 20-17-316-041-0000 20-17-316-041-0000 20-17-316-041-0000 20-17-316-041-0000 20-17-318-041-0000 20-17-318-041-0000 20-17-318-041-0000 20-17-318-041-0000 20-07-418-041-0000 | 5203 S WOLCOTT AVE 6520 S ABERDEEN ST 6528 S ABERDEEN ST 6528 S ABERDEEN ST 6528 S JUSTINE ST 5641 S LAFLIN ST 5641 S LUSTINE ST 5713 S JUSTINE ST 5713 S JUSTINE ST 6217 S MARSHFIELD AVE 6038 S MAY ST 6353 S HOYNE AVE 1542 W 62ND ST 6118 S MAY ST 2208 W 69TH ST 5234 S DAMEN AVE 5346 S HONORE ST 5353 S WOLCOTT AVE | Owned by City | RS-3 RS-3 RS-3 RS-3 RS-3 RS-3 RS-3 RS-3 | 16 NEW CITY 16 ENGLEWOOD 16 ENGLEWOOD 16 ENGLEWOOD 16 WEST ENGLEWOOD 16 ENGLEWOOD 17 ENGLEWOOD 18 ENGLEWOOD 19 ENGLEWOOD 19 ENGLEWOOD 19 ENGLEWOOD 10 ENGLEWOOD 11 ENGLEWOOD 11 ENGLEWOOD 12 ENGLEWOOD 13 ENGLEWOOD 14 ENGLEWOOD 15 ENGLEWOOD 16 ENGLEWOOD 17 ENGLEWOOD 18 ENGLEWOOD 19 ENGLEWOOD 19 ENGLEWOOD 19 ENGLEWOOD 10 ENGLEWOOD 10 ENGLEWOOD 11 ENGLEWOOD 12 ENGLEWOOD 13 ENGLEWOOD 16 EN | Unverified Partially Verified Partially Verified Partially Verified Unverified Unverified Unverified Unverified Unverified Unverified Unverified Unverified | | - - - - - |
| 20-20-217-032-0000 20-20-201-035-0000 20-20-127-035-0000 20-20-17-035-0000 20-17-110-017-0000 20-18-317-013-0000 20-18-431-006-0000 20-18-431-006-0000 20-18-431-006-0000 20-18-408-035-0000 20-19-106-026-0000 20-17-316-041-0000 20-17-316-041-0000 20-17-316-041-0000 20-17-316-041-0000 20-17-316-041-0000 20-17-318-042-0000 | 5203 S WOLCOTT AVE 6520 S ABERDEEN ST 6528 S ABERDEEN ST 6528 S ABERDEEN ST 6528 S ABERDEEN ST 6542 S LAFLIN ST 5431 S JUSTINE ST 5713 S JUSTINE ST 6713 S JUSTINE ST 6217 S MARSHFIELD AVE 6038 S MAY ST 6335 S HOYNE AVE 1542 W 620N ST 6118 S MAY ST 2208 W 69TH ST 2234 S DAMEN AVE 5346 S HONORE ST | Owned by City | RS-3 RS-3 RS-3 RS-3 RS-3 RS-3 RS-3 RS-3 | 16 NEW CITY 16 ENGLEWOOD 16 ENGLEWOOD 16 ENGLEWOOD 16 WEST ENGLEWOOD 16 WEST ENGLEWOOD 16 NEW CITY 16 WEST ENGLEWOOD 16 WEST ENGLEWOOD 16 WEST ENGLEWOOD 16 WEST ENGLEWOOD 16 ENGLEWOOD 16 WEST ENGLEWOOD 16 NEW CITY | Unverified Unverified Unverified Unverified Unverified Unverified Unverified Unverified Unverified Partially Verified Partially Verified Partially Verified Unverified Unverified Unverified Unverified Unverified Unverified | | - - - - - |
| 20-20-217-032-0000 20-20-201-035-0000 20-20-17-035-0000 20-20-17-035-0000 20-18-034-0000 20-17-110-017-0000 20-18-431-006-0000 20-17-116-026-0000 20-17-316-041-0000 20-17-316-041-0000 20-17-416-027-0000 20-17-316-041-0000 20-17-316-041-0000 20-17-316-041-0000 20-17-316-041-0000 20-17-316-041-0000 20-17-316-041-0000 20-17-316-041-0000 20-17-316-041-0000 20-17-316-041-0000 | 5203 S WOLCOTT AVE 6520 S ABERDEEN ST 6328 S ABERDEEN ST 6528 S ABERDEEN ST 6528 S ABERDEEN ST 6428 S JUSTINE ST 5641 S LAFLIN ST 5431 S JUSTINE ST 5713 S JUSTINE ST 6217 S MARSHFIELD AVE 6038 S MAY ST 6353 S HOYNE AVE 1542 W 62ND ST 6118 S MAY ST 52208 W 69TH ST 5224 S DAMEN AVE 5346 S HONORE ST 5353 S WOLCOTT AVE 5541 S ASHAND AVE | Owned by City | RS-3 RS-3 RS-3 RS-3 RS-3 RS-3 RS-3 RS-3 | 16 NEW CITY 16 ENGLEWOOD 16 ENGLEWOOD 16 ENGLEWOOD 16 WEST ENGLEWOOD 16 WEST ENGLEWOOD 16 NEW CITY 16 WEST ENGLEWOOD 16 ENGLEWOOD 16 ENGLEWOOD 16 WEST ENGLEWOOD 16 WEST ENGLEWOOD 16 WEST ENGLEWOOD 16 NEW CITY 16 NEW CITY 16 NEW CITY 16 NEW CITY 16 WEST ENGLEWOOD | Unverified Unverified Unverified Unverified Unverified Unverified Unverified Unverified Unverified Partially Verified Partially Verified Partially Verified Partially Verified Unverified | | - - - - - |
| 20-20-217-032-0000 20-20-201-035-0000 20-20-127-035-0000 20-20-117-035-0000 20-13-100-0000 20-13-110-017-0000 20-13-131-006-0000 20-17-408-035-0000 20-13-410-040000 20-17-416-041-0000 20-17-316-041-0000 20-17-316-041-0000 20-17-316-041-0000 20-07-312-005-0000 20-07-312-005-0000 20-07-312-005-0000 20-07-313-019-0000 20-07-313-019-0000 20-07-313-019-0000 20-07-313-019-0000 20-07-313-019-0000 20-07-318-019-0000 20-07-318-019-0000 20-07-318-019-0000 20-07-318-019-0000 20-07-318-019-0000 20-07-318-019-0000 | 5203 S WOLCOTT AVE 6520 S ABERDEEN ST 6328 S ABERDEEN ST 6528 S ABERDEEN ST 6428 S JUSTINE ST 5641 S LAFLIN ST 5431 S JUSTINE ST 5713 S JUSTINE ST 67217 S MARSHFIELD AVE 6038 S MAY ST 6353 S HOYNE AVE 1542 W 62ND ST 6118 S MAY ST 52208 W 69TH ST 5234 S DAMEN AVE 5346 S HONORE ST 5353 S WOLCOTT AVE 5730 S RACINE AVE 6745 S PAULINA ST 6518 S HOYNE AVE | Owned by City | RS-3 RS-3 RS-3 RS-3 RS-3 RS-3 RS-3 RS-3 | 16 NEW CITY 16 ENGLEWOOD 16 ENGLEWOOD 16 ENGLEWOOD 16 WEST ENGLEWOOD 16 WEST ENGLEWOOD 16 NEW CITY 16 WEST ENGLEWOOD 16 ENGLEWOOD 16 ENGLEWOOD 16 WEST ENGLEWOOD 16 WEST ENGLEWOOD 16 WEST ENGLEWOOD 16 CHICAGO LAWN 16 NEW CITY 16 NEW CITY 16 NEW CITY 16 NEW CITY 16 WEST ENGLEWOOD | Unverified Unverified Unverified Unverified Unverified Unverified Unverified Unverified Unverified Partially Verified Partially Verified Partially Verified Unverified | | - - - - - |
| 20-20-217-032-0000 20-20-201-035-0000 20-20-127-035-0000 20-20-117-035-0000 20-13-110-017-0000 20-13-110-017-0000 20-13-13-10-13-0000 20-13-431-006-0000 20-13-431-006-0000 20-13-16-026-0000 20-17-316-041-0000 20-17-316-041-0000 20-17-316-041-0000 20-17-312-005-0000 20-07-418-042-0000 20-07-418-042-0000 20-17-123-037-0000 20-17-120-030-0000 20-17-123-037-0000 20-19-19-06-021-0000 20-19-19-06-0000 20-17-123-030-0000 20-17-127-006-0000 | 5203 S WOLCOTT AVE 6520 S ABERDEEN ST 6528 S ABERDEEN ST 6528 S ABERDEEN ST 6528 S ABERDEEN ST 6542 S LAFLIN ST 5431 S JUSTINE ST 5713 S JUSTINE ST 6217 S MARSHFIELD AVE 6038 S MAY ST 6335 S HOYNE AVE 1542 W 6270 S T 6118 S MAY ST 2208 W 6971 S T 2208 W 6971 S T 2334 S DAMEN AVE 5346 S HONORE ST 5333 S WOLCOTT AVE 5541 S ASHLAND AVE 5730 S RACINE AVE 6745 S PAULINA ST 6518 S HOYNE AVE 6745 S PAULINA ST 6518 S HOYNE AVE | Owned by City | RS-3 RS-3 RS-3 RS-3 RS-3 RS-3 RS-3 RS-3 | 16 NEW CITY 16 ENGLEWOOD 16 ENGLEWOOD 16 ENGLEWOOD 16 WEST ENGLEWOOD 16 WEST ENGLEWOOD 16 WEST ENGLEWOOD 16 NEW CITY 16 WEST ENGLEWOOD 16 WEST ENGLEWOOD 16 ENGLEWOOD 16 ENGLEWOOD 16 WEST ENGLEWOOD 16 CHICAGO LAWN 16 NEW CITY 16 NEW CITY 16 NEW CITY 16 NEW CITY 16 WEST ENGLEWOOD | Unverified Partially Verified Partially Verified Partially Verified Unverified | | - - - - - |
| 20-20-217-032-0000 20-20-201-035-0000 20-20-17-035-0000 20-20-108-034-0000 20-17-110-017-0000 20-18-431-006-0000 20-18-431-006-0000 20-18-431-006-0000 20-19-106-026-0000 20-19-313-019-0000 20-19-313-019-0000 20-07-418-021-0000 20-07-418-021-0000 20-17-100-012-0000 20-19-313-019-0000 20-19-313-019-0000 20-19-313-019-0000 20-19-313-019-0000 20-19-313-019-0000 20-19-313-019-0000 20-19-313-019-0000 20-19-313-019-0000 20-19-313-019-0000 20-19-313-019-0000 20-19-313-019-0000 20-19-313-019-0000 20-19-313-019-0000 20-19-313-019-0000 20-19-313-019-0000 20-19-313-019-0000 | 5203 S WOLCOTT AVE 6520 S ABERDEEN ST 6528 S ABERDEEN ST 6528 S ABERDEEN ST 6428 S JUSTINE ST 56413 S LAFLIN ST 54313 S JUSTINE ST 5713 S JUSTINE ST 67217 S MARSHFIELD AVE 6038 S MAY ST 6325 S HOVNE AVE 1542 W 62ND ST 6118 S MAY ST 52208 W 69TH ST 5234 S DAMEN AVE 5346 S HONORE ST 5353 S HOVICOTT AVE 55413 S SHLAND AVE 5730 S RACINE AVE 6745 S PAULINA ST 6518 S HOVNE AVE 6745 S PAULINA ST 6518 S HOVNE AVE 6745 S CAPENTER ST 6534 S ABERDEEN ST | Owned by City | RS-3 RS-3 RS-3 RS-3 RS-3 RS-3 RS-3 RS-3 | 16 NEW CITY 16 ENGLEWOOD 16 ENGLEWOOD 16 ENGLEWOOD 16 WEST ENGLEWOOD 16 WEST ENGLEWOOD 16 NEW CITY 16 WEST ENGLEWOOD 16 NEW CITY 16 WEST ENGLEWOOD 16 ENGLEWOOD 16 ENGLEWOOD 16 ENGLEWOOD 16 WEST ENGLEWOOD 16 ENGLEWOOD 16 CHICAGO LAWN 16 NEW CITY 16 WEST ENGLEWOOD 16 ENGLEWOOD 16 ENGLEWOOD 16 ENGLEWOOD | Unverified Partially Verified Partially Verified Partially Verified Partially Verified Unverified | | - - - - - |
| 20-2-217-032-0000 20-20-201-035-0000 20-20-127-035-0000 20-20-18-034-0000 20-17-110-017-0000 20-18-317-013-0000 20-17-110-0000 20-18-311-013-0000 20-18-311-013-0000 20-18-311-016-0000 20-18-313-019-0000 20-18-313-019-0000 20-18-313-019-0000 20-07-312-005-0000 20-07-312-005-0000 20-07-312-005-0000 20-17-109-0000 20-17-109-0000 20-17-109-0000 20-17-109-0000 20-17-109-0000 20-17-109-0000 20-17-109-0000 20-17-109-0000 20-17-109-0000 20-17-109-0000 20-17-109-0000 20-17-109-0000 20-17-109-0000 20-17-109-0000 20-17-109-00000 20-17-109-00000 20-17-109-00000 20-17-109-00000 20-17-109-00000 20-17-109-00000 | 5203 S WOLCOTT AVE 6520 S ABERDEEN ST 6328 S ABERDEEN ST 6528 S ABERDEEN ST 6428 S JUSTINE ST 5641 S LAFLIN ST 5431 S JUSTINE ST 5713 S JUSTINE ST 67217 S MARSHFIELD AVE 6038 S MAY ST 6353 S HOYNE AVE 1542 W 62ND ST 6118 S MAY ST 52208 W 69TH ST 5234 S DAMEN AVE 5346 S HONORE ST 5353 S WOLCOTT AVE 5541 S ASHLAND AVE 5730 S RACINE AVE 6745 S PAULINA ST 6518 S HOYNE AVE 6215 S CARPENTER ST 6534 S ABERDEEN ST 6534 S ABERDEEN ST 6536 S ABERDEEN ST 6536 S ABERDEEN ST | Owned by City | RS-3 RS-3 RS-3 RS-3 RS-3 RS-3 RS-3 RS-3 | 16 NEW CITY 16 ENGLEWOOD 16 ENGLEWOOD 16 ENGLEWOOD 16 WEST ENGLEWOOD 16 WEST ENGLEWOOD 16 NEW CITY 16 WEST ENGLEWOOD 16 ENGLEWOOD 16 ENGLEWOOD 16 WEST ENGLEWOOD 16 WEST ENGLEWOOD 16 WEST ENGLEWOOD 16 CHICAGO LAWN 16 NEW CITY 16 NEW CITY 16 NEW CITY 16 NEW CITY 16 WEST ENGLEWOOD 16 ENGLEWOOD | Unverified Partially Verified Partially Verified Partially Verified Unverified | | - - - - - |
| 20-20-217-032-0000 20-20-201-035-0000 20-20-127-035-0000 20-20-117-035-0000 20-20-138-034-0000 20-17-110-017-0000 20-18-317-013-0000 20-18-317-013-0000 20-18-31-016-0000 20-18-316-0010 20-17-316-041-0000 20-17-316-041-0000 20-17-316-041-0000 20-17-316-041-0000 20-07-312-005-0000 20-07-418-042-0000 20-07-418-042-0000 20-17-100-012-0000 20-17-100-012-0000 20-17-127-036-0000 20-17-127-036-0000 20-17-328-035-0000 20-17-328-035-0000 20-17-328-035-0000 20-20-01-0000 | 5203 S WOLCOTT AVE 6520 S ABERDEEN ST 6528 S ABERDEEN ST 6528 S ABERDEEN ST 6528 S ABERDEEN ST 6528 S JUSTINE ST 5641 S LAFLIN ST 5431 S JUSTINE ST 5713 S JUSTINE ST 6217 S MARSHFIELD AVE 6038 S MAY ST 6335 S HOYNE AVE 1542 W 620N ST 6118 S MAY ST 2208 W 69TH ST 2208 W 69TH ST 2334 S DAMEN AVE 5346 S HONORE ST 5333 S WOLCOTT AVE 5541 S ASHLAND AVE 5730 S RACINE AVE 6745 S PAULINA ST 6518 S HOYNE AVE 6215 S CARPENTER ST 6534 S ABERDEEN ST 6534 S ABERDEEN ST 6536 S LOOMIS BLVD 6727 S MAY ST | Owned by City | RS-3 RS-3 RS-3 RS-3 RS-3 RS-3 RS-3 RS-3 | 16 NEW CITY 16 ENGLEWOOD 16 ENGLEWOOD 16 ENGLEWOOD 16 WEST ENGLEWOOD 16 WEST ENGLEWOOD 16 WEST ENGLEWOOD 16 NEW CITY 16 WEST ENGLEWOOD 16 WEST ENGLEWOOD 16 ENGLEWOOD 16 ENGLEWOOD 16 WEST ENGLEWOOD 16 CHICAGO LAWN 16 NEW CITY 16 NEW CITY 16 NEW CITY 16 NEW CITY 16 WEST ENGLEWOOD 16 ENGLEWOOD 16 ENGLEWOOD 16 ENGLEWOOD 16 WEST ENGLEWOOD | Unverified Partially Verified Partially Verified Partially Verified Partially Verified Unverified | | - - - - - |
| 20-2-217-032-0000 20-20-201-035-0000 20-20-127-035-0000 20-20-18-034-0000 20-17-110-017-0000 20-18-317-013-0000 20-17-110-0000 20-18-311-013-0000 20-18-311-013-0000 20-18-311-016-0000 20-18-313-019-0000 20-18-313-019-0000 20-18-313-019-0000 20-07-312-005-0000 20-07-312-005-0000 20-07-312-005-0000 20-17-109-0000 20-17-109-0000 20-17-109-0000 20-17-109-0000 20-17-109-0000 20-17-109-0000 20-17-109-0000 20-17-109-0000 20-17-109-0000 20-17-109-0000 20-17-109-0000 20-17-109-0000 20-17-109-0000 20-17-109-0000 20-17-109-00000 20-17-109-00000 20-17-109-00000 20-17-109-00000 20-17-109-00000 20-17-109-00000 | 5203 S WOLCOTT AVE 6520 S ABERDEEN ST 6328 S ABERDEEN ST 6528 S ABERDEEN ST 6428 S JUSTINE ST 5641 S LAFLIN ST 5431 S JUSTINE ST 5713 S JUSTINE ST 67217 S MARSHFIELD AVE 6038 S MAY ST 6353 S HOYNE AVE 1542 W 62ND ST 6118 S MAY ST 52208 W 69TH ST 5234 S DAMEN AVE 5346 S HONORE ST 5353 S WOLCOTT AVE 5541 S ASHLAND AVE 5730 S RACINE AVE 6745 S PAULINA ST 6518 S HOYNE AVE 6215 S CARPENTER ST 6534 S ABERDEEN ST 6534 S ABERDEEN ST 6536 S ABERDEEN ST 6536 S ABERDEEN ST | Owned by City | RS-3 RS-3 RS-3 RS-3 RS-3 RS-3 RS-3 RS-3 | 16 NEW CITY 16 ENGLEWOOD 16 ENGLEWOOD 16 ENGLEWOOD 16 WEST ENGLEWOOD 16 WEST ENGLEWOOD 16 NEW CITY 16 WEST ENGLEWOOD 16 ENGLEWOOD 16 ENGLEWOOD 16 WEST ENGLEWOOD 16 WEST ENGLEWOOD 16 WEST ENGLEWOOD 16 CHICAGO LAWN 16 NEW CITY 16 NEW CITY 16 NEW CITY 16 NEW CITY 16 WEST ENGLEWOOD 16 ENGLEWOOD | Unverified Partially Verified Partially Verified Partially Verified Unverified | | - - - - - |
| 20-20-217-032-0000 20-20-201-035-0000 20-20-17-035-0000 20-20-108-034-0000 20-17-110-017-0000 20-18-431-006-0000 20-18-431-006-0000 20-18-431-006-0000 20-19-106-026-0000 20-19-313-019-0000 20-19-313-019-0000 20-07-418-021-0000 20-07-418-021-0000 20-19-313-019-0000 20-19-313-019-0000 20-19-313-019-0000 20-19-313-019-0000 20-19-313-019-0000 20-17-100-012-0000 20-17-107-010-0000 20-17-128-0000 20-17-328-0000 20-17-328-0000 20-17-328-035-0000 20-20-401-012-0000 20-19-10000 20-19-100000 20-19-100000 20-19-1000000000000000000000000000000000 | 5203 S WOLCOTT AVE 6520 S ABERDEEN ST 6528 S ABERDEEN ST 6528 S ABERDEEN ST 6428 S JUSTINE ST 5641 S LAFLIN ST 5431 S JUSTINE ST 5731 S JUSTINE ST 67217 S MARSHFIELD AVE 6038 S MAY ST 6325 S HOYNE AVE 1542 W 62ND ST 6118 S MAY ST 52208 W 69TH ST 5234 S DAMEN AVE 5346 S HONORE ST 5335 S HOYLCOTT AVE 5541 S ASHLAND AVE 5730 S RACINE AVE 6745 S PAULINA ST 6518 S HOYNE AVE 6215 S CARPENTER ST 6534 S ABERDEEN ST 6250 S LOOMIS BLVD 6727 S MAY ST | Owned by City | RS-3 RS-3 RS-3 RS-3 RS-3 RS-3 RS-3 RS-3 | 16 NEW CITY 16 ENGLEWOOD 16 ENGLEWOOD 16 ENGLEWOOD 16 WEST ENGLEWOOD 16 WEST ENGLEWOOD 16 NEW CITY 16 WEST ENGLEWOOD 16 WEST ENGLEWOOD 16 ENGLEWOOD 16 ENGLEWOOD 16 WEST ENGLEWOOD 16 CHICAGO LAWN 16 NEW CITY 16 WEST ENGLEWOOD 16 WEST ENGLEWOOD 16 WEST ENGLEWOOD 16 WEST ENGLEWOOD 16 MEST ENGLEWOOD 16 ENGLEWOOD 16 ENGLEWOOD 16 ENGLEWOOD 16 MEST ENGLEWOOD 16 ENGLEWOOD 16 ENGLEWOOD 16 ENGLEWOOD 16 WEST ENGLEWOOD | Unverified Partially Verified Partially Verified Partially Verified Unverified | | - - - - - |
| 20-2-217-032-0000 20-20-217-035-0000 20-20-127-035-0000 20-20-17-035-0000 20-17-110-017-0000 20-18-0317-013-0000 20-17-110-017-0000 20-18-017-018-0000 20-18-018-018-0000 20-18-018-018-0000 20-18-018-018-0000 20-18-018-018-018-0000 20-18-018-018-018-0000 20-18-018-018-018-0000 20-07-312-005-0000 20-07-312-005-0000 20-07-312-005-0000 20-18-018-018-018-018-018-018-018-018-018 | 5203 S WOLCOTT AVE 6520 S ABERDEEN ST 6528 S ABERDEEN ST 6528 S ABERDEEN ST 6428 S JUSTINE ST 5641 S LAFLIN ST 5431 S JUSTINE ST 5731 S JUSTINE ST 67217 S MARSHFIELD AVE 6038 S MAY ST 6323 S HOYNE AVE 1542 W 62ND ST 6118 S MAY ST 52208 W 69TH ST 5234 S DAMEN AVE 5346 S HONORE ST 5353 S WOLCOTT AVE 5541 S ASHLAND AVE 5730 S RACINE AVE 6745 S PAULINA ST 6518 S HOYNE AVE 6215 S CARPENTER ST 6526 S LOOMIS BLVD 6727 S MAY ST 6613 HAMILTON AVE 5745 S THROOP ST 66337 S CARPENTER ST 66337 S CARPENTER ST 5634 S ABERDEEN ST 6625 S THROOP ST 66337 S CARPENTER ST 56335 S CARPENTER ST 56335 S CARPENTER ST 56337 S CARPENTER ST | Owned by City | RS-3 RS-3 RS-3 RS-3 RS-3 RS-3 RS-3 RS-3 | 16 NEW CITY 16 ENGLEWOOD 16 ENGLEWOOD 16 ENGLEWOOD 16 WEST ENGLEWOOD 16 WEST ENGLEWOOD 16 WEST ENGLEWOOD 16 NEW CITY 16 WEST ENGLEWOOD 16 ENGLEWOOD 16 ENGLEWOOD 16 ENGLEWOOD 16 WEST ENGLEWOOD 16 ENGLEWOOD 16 ENGLEWOOD 16 ENGLEWOOD 16 WEST ENGLEWOOD 16 MEST ENGLEWOOD 16 ENGLEWOOD 16 ENGLEWOOD 16 ENGLEWOOD 16 ENGLEWOOD 16 ENGLEWOOD 16 ENGLEWOOD | Unverified Partially Verified Partially Verified Partially Verified Partially Verified Unverified | | - - - - - |
| 20-2-217-032-0000 20-20-217-035-0000 20-20-127-035-0000 20-20-17-035-0000 20-17-110-017-0000 20-18-0317-013-0000 20-17-110-017-0000 20-18-017-018-0000 20-18-018-018-0000 20-18-018-018-0000 20-18-018-018-0000 20-18-018-018-018-0000 20-18-018-018-018-0000 20-18-018-018-018-0000 20-18-018-018-018-0000 20-07-018-018-018-018-018-018-018-018-018-018 | 5203 S WOLCOTT AVE 6520 S ABERDEEN ST 6338 S ABERDEEN ST 6528 S ABERDEEN ST 6528 S ABERDEEN ST 6428 S JUSTINE ST 5641 S LAFLIN ST 5431 S JUSTINE ST 5713 S JUSTINE ST 6217 S MARSHFIELD AVE 6038 S MAY ST 6353 S HOYNE AVE 1542 W 62ND ST 6118 S MAY ST 2208 W 69TH ST 5234 S DAMEN AVE 5346 S HONORE ST 5353 S WOLCOTT AVE 5541 S ASHLAND AVE 5730 S RACINE AVE 67745 S PAULINA ST 6518 S HOYNE AVE 6215 S CARPENTER ST 6534 S ABERDEEN ST 6250 S LOOMIS BLVD 6727 S MAY ST 6641 S HAMILTON AVE 5745 S THROOP ST 6337 S CARPENTER ST 6534 S HONORE ST 6337 S CARPENTER ST 6534 S ABERDEEN ST 6250 S LOOMIS BLVD 6727 S MAY ST 6641 S HAMILTON AVE 5745 S THROOP ST 6337 S CARPENTER ST 5224 S WINCHESTER AVE 5224 S WOLCOTT AVE | Owned by City | RS-3 RS-3 RS-3 RS-3 RS-3 RS-3 RS-3 RS-3 | 16 NEW CITY 16 ENGLEWOOD 16 ENGLEWOOD 16 ENGLEWOOD 16 WEST ENGLEWOOD 16 WEST ENGLEWOOD 16 NEW CITY 16 WEST ENGLEWOOD 16 NEW CITY 16 WEST ENGLEWOOD 16 ENGLEWOOD 16 ENGLEWOOD 16 WEST ENGLEWOOD 16 ENGLEWOOD 16 CHICAGO LAWN 16 NEW CITY 16 WEST ENGLEWOOD 16 ENGLEWOOD 16 ENGLEWOOD 16 ENGLEWOOD 16 WEST ENGLEWOOD 16 ENGLEWOOD 16 ENGLEWOOD 16 NEW CITY 16 NEW CITY | Unverified Partially Verified Partially Verified Partially Verified Partially Verified Unverified | | - - - - - |
| 20-20-217-032-0000 20-20-201-035-0000 20-20-10-305-0000 20-20-108-034-0000 20-17-110-017-0000 20-18-317-013-0000 20-17-110-017-0000 20-18-317-013-0000 20-18-31-006-0000 20-18-316-006-0000 20-17-316-041-0000 20-17-316-041-0000 20-17-316-041-0000 20-17-316-041-0000 20-17-312-005-0000 20-07-312-005-0000 20-07-312-005-0000 20-17-100-012-0000 20-17-100-012-0000 20-17-100-012-0000 20-17-120-017-0000 20-17-120-017-0000 20-17-120-017-0000 20-17-120-017-0000 20-17-120-017-0000 20-17-120-017-0000 20-17-122-017-0000 20-17-122-017-0000 20-17-122-017-0000 20-17-122-017-0000 20-17-122-017-0000 20-17-122-017-0000 20-17-122-017-0000 20-17-122-017-0000 20-17-122-017-0000 20-17-122-017-0000 20-17-122-017-0000 20-17-122-017-0000 20-17-122-017-0000 20-17-122-017-0000 20-17-409-018-0000 20-07-409-018-0000 20-07-409-034-0000 20-18-207-029-0000 | 5203 S WOLCOTT AVE 6520 S ABERDEEN ST 6528 S ABERDEEN ST 6528 S ABERDEEN ST 6528 S ABERDEEN ST 6428 S JUSTINE ST 5641 S LAFLIN ST 5431 S JUSTINE ST 5731 S JUSTINE ST 6217 S MARSHFIELD AVE 6038 S MAY ST 6323 S HOVNE AVE 1542 W 62ND ST 6118 S MAY ST 5224 S DAMEN AVE 5345 S HONORE ST 5234 S DAMEN AVE 5345 S HONORE ST 5353 S WOLCOTT AVE 5541 S ASHLAND AVE 5740 S RACINE AVE 6745 S PAULINA ST 6518 S HOVNE AVE 6745 S TAROPENTER ST 6534 S ABERDEEN ST 6250 S LOOMIS BLVD 6727 S MAY ST 6641 S HAMILTON AVE 5745 S THROOP ST 6337 S CARPENTER ST 5233 S WINCHESTER AVE 5245 S WOLCOTT AVE 5545 S WOLCOTT AVE 5545 S WOLCOTT AVE | Owned by City | RS-3 RS-3 RS-3 RS-3 RS-3 RS-3 RS-3 RS-3 | 16 NEW CITY 16 ENGLEWOOD 16 ENGLEWOOD 16 ENGLEWOOD 16 WEST ENGLEWOOD 16 WEST ENGLEWOOD 16 WEST ENGLEWOOD 16 NEW CITY 16 WEST ENGLEWOOD 16 ENGLEWOOD 16 ENGLEWOOD 16 ENGLEWOOD 16 WEST ENGLEWOOD 16 WEST ENGLEWOOD 16 WEST ENGLEWOOD 16 ENGLEWOOD 16 CHICAGO LAWN 16 NEW CITY 16 NEW CITY 16 NEW CITY 16 WEST ENGLEWOOD 16 ENGLEWOOD 16 ENGLEWOOD 16 ENGLEWOOD 16 WEST ENGLEWOOD 16 NEST ENGLEWOOD 16 NEW CITY 16 WEST ENGLEWOOD | Unverified Partially Verified Partially Verified Partially Verified Unverified | | - - - - - |
| 20-2-217-032-0000 20-20-217-035-0000 20-20-127-035-0000 20-20-17-035-0000 20-17-110-017-0000 20-18-0317-013-0000 20-17-110-017-0000 20-18-017-018-0000 20-18-018-018-0000 20-18-018-018-0000 20-18-018-018-0000 20-18-018-018-018-0000 20-18-018-018-018-0000 20-18-018-018-018-0000 20-18-018-018-018-0000 20-07-018-018-018-018-018-018-018-018-018-018 | 5203 S WOLCOTT AVE 6520 S ABERDEEN ST 6338 S ABERDEEN ST 6528 S ABERDEEN ST 6528 S ABERDEEN ST 6428 S JUSTINE ST 5641 S LAFLIN ST 5431 S JUSTINE ST 5713 S JUSTINE ST 6217 S MARSHFIELD AVE 6038 S MAY ST 6353 S HOYNE AVE 1542 W 62ND ST 6118 S MAY ST 2208 W 69TH ST 5234 S DAMEN AVE 5346 S HONORE ST 5353 S WOLCOTT AVE 5541 S ASHLAND AVE 5730 S RACINE AVE 67745 S PAULINA ST 6518 S HOYNE AVE 6215 S CARPENTER ST 6534 S ABERDEEN ST 6250 S LOOMIS BLVD 6727 S MAY ST 6641 S HAMILTON AVE 5745 S THROOP ST 6337 S CARPENTER ST 6534 S HONORE ST 6337 S CARPENTER ST 6534 S ABERDEEN ST 6250 S LOOMIS BLVD 6727 S MAY ST 6641 S HAMILTON AVE 5745 S THROOP ST 6337 S CARPENTER ST 5224 S WINCHESTER AVE 5224 S WOLCOTT AVE | Owned by City | RS-3 RS-3 RS-3 RS-3 RS-3 RS-3 RS-3 RS-3 | 16 NEW CITY 16 ENGLEWOOD 16 ENGLEWOOD 16 ENGLEWOOD 16 WEST ENGLEWOOD 16 WEST ENGLEWOOD 16 NEW CITY 16 WEST ENGLEWOOD 16 NEW CITY 16 WEST ENGLEWOOD 16 ENGLEWOOD 16 ENGLEWOOD 16 WEST ENGLEWOOD 16 ENGLEWOOD 16 CHICAGO LAWN 16 NEW CITY 16 WEST ENGLEWOOD 16 ENGLEWOOD 16 ENGLEWOOD 16 ENGLEWOOD 16 WEST ENGLEWOOD 16 ENGLEWOOD 16 ENGLEWOOD 16 NEW CITY 16 NEW CITY | Unverified Partially Verified Partially Verified Partially Verified Partially Verified Unverified | | - - - - - |

| 20-17-129-006-0000 | 5815 S ADA ST | Owned by City - | RS-3 | 16 WEST ENGLEWOOD | Unverified | - |
|------------------------------------------|------------------------------------------|------------------------------------|----------------|------------------------------------------------|------------------------------------------|--------------|
| 20-07-417-011-0000 | 5327 S WINCHESTER AVE | Owned by City - | RS-3 | 16 NEW CITY | Unverified | - |
| 20-08-313-002-0000 | 5305 S JUSTINE ST | Owned by City - | B1-1 | 16 NEW CITY | Unverified | - |
| 20-17-402-009-0000 | 1039 W 59TH ST | Owned by City - | B3-1 | 16 ENGLEWOOD | Unverified | - |
| 20-17-105-013-0000 20-17-209-043-0000 | 5527 S ADA ST 5650 S ABERDEEN ST | Owned by City - Owned by City - | RS-3 RS-3 | 16 WEST ENGLEWOOD 16 ENGLEWOOD | Partially Verified Unverified | - |
| 20-17-324-010-0000 | 6159 S ELIZABETH ST | Owned by City - | RS-3 | 16 WEST ENGLEWOOD | Unverified | - |
| 20-17-123-042-0000 | 5752 S RACINE AVE | Owned by City - | B1-1 | 16 WEST ENGLEWOOD | Unverified | - |
| 20-17-326-002-0000 | 6203 S JUSTINE ST | Owned by City - | RS-3 | 16 WEST ENGLEWOOD | Unverified | |
| 20-17-423-067-0000 | 807 W 61ST ST | Owned by City - | B2-2 | 16 ENGLEWOOD | Unverified | - |
| 20-07-409-042-0000 | 5244 S WOLCOTT AVE | Owned by City - | RS-3 | 16 NEW CITY | Unverified | - |
| 20-20-224-019-0000 20-17-416-004-0000 | 6612 S MAY ST 6111 S RACINE AVE | Owned by City - Owned by City - | RS-3 RS-3 | 16 ENGLEWOOD 16 ENGLEWOOD | Unverified Partially Verified | - |
| 20-20-111-014-0000 | 6433 S BISHOP ST | Owned by City - | RS-3 | 16 WEST ENGLEWOOD | Unverified | |
| 20-20-201-012-0000 | 6323 S MAY ST | Owned by City - | RS-3 | 16 ENGLEWOOD | Unverified | - |
| 20-17-109-020-0000 | 5651 S JUSTINE ST | Owned by City - | RS-3 | 16 WEST ENGLEWOOD | Unverified | - |
| 20-17-416-029-0000 | 6124 S MAY ST | Owned by City - | RS-3 | 16 ENGLEWOOD | Partially Verified | - |
| 20-17-101-029-0000 | 5538 S LAFLIN ST | Owned by City - | RS-3 | 16 WEST ENGLEWOOD | Partially Verified | |
| 20-07-409-024-0000 | 5200 S WOLCOTT AVE | Owned by City - | RS-3 | 16 NEW CITY | Unverified | - |
| 20-07-414-006-0000 20-17-205-008-0000 | 5215 S PAULINA ST 5515 S SANGAMON ST | Owned by City - Owned by City - | RS-3 RT-4 | 16 NEW CITY 16 ENGLEWOOD | Unverified Partially Verified | - |
| 20-17-103-011-0000 | 5523 S BISHOP ST | Owned by City - | RS-3 | 16 WEST ENGLEWOOD | Unverified | |
| 20-07-409-032-0000 | 5220 S WOLCOTT AVE | Owned by City - | RS-3 | 16 NEW CITY | Unverified | - |
| 20-17-218-014-0000 | 5731 S ABERDEEN ST | Owned by City - | RS-3 | 16 ENGLEWOOD | Partially Verified | - |
| 20-19-313-011-0000 | 6827 S BELL AVE | Owned by City - | M1-1 | 16 CHICAGO LAWN | Unverified | - |
| 20-17-400-040-0000 | 5942 S MAY ST | Owned by City - | RS-3 | 16 ENGLEWOOD | Unverified | - |
| 20-20-200-010-0000 20-07-423-029-0000 | 6319 S RACINE AVE 5310 S ASHLAND AVE | Owned by City - Owned by City - | RT-4 C1-2 | 16 ENGLEWOOD 16 NEW CITY | Unverified Unverified | - |
| 20-07-423-030-0000 | 5312 S ASHLAND AVE | Owned by City - | C1-2 | 16 NEW CITY | Unverified | |
| 20-17-115-025-0000 | 5600 S RACINE AVE | Owned by City - | B1-1 | 16 WEST ENGLEWOOD | Unverified | _ |
| 20-17-419-036-0000 | 6138 S MORGAN ST | Owned by City - | RS-3 | 16 ENGLEWOOD | Unverified | - |
| 20-08-308-001-0000 | 5201 S ASHLAND AVE | Owned by City - | C1-2 | 16 NEW CITY | Unverified | |
| 20-17-114-030-0000 | 5612 S ELIZABETH ST | Owned by City - | RS-3 | 16 WEST ENGLEWOOD | Partially Verified | - |
| 20-07-409-030-0000 | 5216 S WOLCOTT AVE | Owned by City - | RS-3 | 16 NEW CITY | Unverified | - |
| 20-09-328-011-0000 20-07-425-017-0000 | 727 W 60TH PL 5441 S WINCHESTER AVE | Owned by City - Owned by City - | RS-3 RS-3 | 16 ENGLEWOOD 16 NEW CITY | Unverified Unverified | - |
| 20-17-418-044-0000 | 6158 S CARPENTER ST | Owned by City - | RS-3 | 16 ENGLEWOOD | Unverified | |
| 20-19-313-009-0000 | 6821 S BELL AVE | Owned by City - | M1-1 | 16 CHICAGO LAWN | Unverified | _ |
| 20-19-402-029-0000 | 6714 S HONORE ST | Owned by City - | RS-3 | 16 WEST ENGLEWOOD | Unverified | - |
| 20-20-115-003-0000 | 1415 W 65TH ST | Owned by City - | RS-3 | 16 WEST ENGLEWOOD | Unverified | - |
| 20-20-201-030-0000 | 6322 S ABERDEEN ST | Owned by City - | RS-3 | 16 ENGLEWOOD | Partially Verified | - |
| 20-07-411-024-0000 | 5206 S WOOD ST | Owned by City - | RS-3 | 16 NEW CITY | Unverified | - |
| 20-17-329-034-0000 20-17-403-043-0000 | 1348 W 63RD ST 5958 S MORGAN ST | Owned by City - Owned by City - | PD 911 RS-3 | 16 WEST ENGLEWOOD 16 ENGLEWOOD | Unverified | - |
| 20-17-218-012-0000 | 5727 S ABERDEEN ST | Owned by City - Owned by City - | RS-3 | 16 ENGLEWOOD | Partially Verified Partially Verified | |
| 20-17-225-021-0000 | 5840 S ABERDEEN ST | Owned by City - | M1-1 | 16 ENGLEWOOD | Unverified | - |
| 20-19-124-001-0000 | 6601 S CLAREMONT AVE | Owned by City - | RS-2 | 16 CHICAGO LAWN | Unverified | |
| 20-17-219-031-0000 | 5714 S MORGAN ST | Owned by City - | RS-3 | 16 ENGLEWOOD | Unverified | - |
| 20-07-430-035-0000 | 5438 S MARSHFIELD AVE | Owned by City - | RS-3 | 16 NEW CITY | Unverified | - |
| 20-17-318-033-0000 20-20-202-026-0000 | 1456 W 62ND ST 6326 S CARPENTER ST | Owned by City - Owned by City - | RS-3 RS-3 | 16 WEST ENGLEWOOD 16 ENGLEWOOD | Partially Verified Unverified | - |
| 20-17-126-033-0000 | 1436 W 59TH ST | Owned by City - | M1-1 | 16 WEST ENGLEWOOD | Unverified | |
| 20-20-400-012-0000 | 6727 S RACINE AVE | Owned by City - | RS-3 | 16 ENGLEWOOD | Unverified | - |
| 20-20-209-005-0000 | 6415 S MAY ST | Owned by City - | RS-3 | 16 ENGLEWOOD | Unverified | - |
| 20-18-431-004-0000 | 6209 S MARSHFIELD AVE | Owned by City - | RS-3 | 16 WEST ENGLEWOOD | Unverified | - |
| 20-17-317-051-0000 | 1502 W 62ND ST | Owned by City - | RS-3 | 16 WEST ENGLEWOOD | Partially Verified | |
| 20-07-418-028-0000 20-20-209-021-0000 | 5310 S HONORE ST 6459 S MAY ST | Owned by City - | RS-3 RS-3 | 16 NEW CITY 16 ENGLEWOOD | Unverified Unverified | - |
| 20-17-426-002-0000 | 6205 S ABERDEEN ST | Owned by City - Owned by City - | RS-3 | 16 ENGLEWOOD | Unverified | |
| 20-20-112-044-0000 | 6550 S JUSTINE ST | Owned by City - | RS-3 | 16 WEST ENGLEWOOD | Unverified | - |
| 20-07-415-031-0000 | 5224 S ASHLAND AVE | Owned by City - | C1-2 | 16 NEW CITY | Partially Verified | - |
| 20-17-227-034-0000 | 1014 W 59TH ST | Owned by City - | B3-1 | 16 ENGLEWOOD | Unverified | - |
| 20-07-424-034-0000 | 5448 S WINCHESTER AVE | Owned by City - | RT-4 | 16 NEW CITY | Partially Verified | - |
| 20-17-417-028-0000 20-17-122-004-0000 | 6128 S ABERDEEN ST 5711 S THROOP ST | Owned by City - Owned by City - | RS-3 RS-3 | 16 ENGLEWOOD 16 WEST ENGLEWOOD | Unverified Unverified | - |
| 20-17-122-004-0000 | 5723 S MAY ST | Owned by City - | RS-3 | 16 ENGLEWOOD | Partially Verified | |
| 20-29-430-031-0000 | 840 W 79TH ST | Owned by City - | B1-2 | 17 AUBURN GRESHAM | Unverified | _ |
| 20-33-100-025-0000 | 7922 S EMERALD AVE | Owned by City - | B1-2 | 17 AUBURN GRESHAM | Verified | 12/27/1978 - |
| 20-28-318-018-0000 | 7741 S FIELDING AVE | Owned by City - | RT-4 | 17 GREATER GRAND CROSSING | Unverified | - |
| 20-29-415-026-0000 | 7634 S HALSTED ST | Owned by City - | B1-2 | 17 AUBURN GRESHAM | Unverified | |
| 20-29-420-001-0000 20-29-423-026-0000 | 7701 S MORGAN ST 7728 S HALSTED ST | Owned by City - Owned by City - | RS-3 B3-1 | 17 AUBURN GRESHAM 17 AUBURN GRESHAM | Unverified Unverified | - |
| 20-29-423-026-0000 | 7720 S EGGLESTON AVE | Owned by City - | RT-4 | 17 GREATER GRAND CROSSING | Unverified | |
| 20-28-321-001-0000 | 7801 S HALSTED ST | Owned by City - | B1-3 | 17 AUBURN GRESHAM | Partially Verified | 6/18/2002 - |
| 20-28-321-002-0000 | 7805 S HALSTED ST | Owned by City - | B1-3 | 17 AUBURN GRESHAM | Verified | 1/7/1999 - |
| 20-32-103-008-0000 | 1401 W 79TH ST | Owned by City - | B1-2 | 17 AUBURN GRESHAM | Verified | 8/16/1999 - |
| 20-32-104-006-0000 | 1343 W 79TH ST | Owned by City - | B1-2 | 17 AUBURN GRESHAM | Verified | 5/13/1999 - |
| 20-32-105-001-0000 20-32-105-005-0000 | 1323 W 79TH ST 1301 W 79TH ST | Owned by City - Owned by City - | B1-2 B1-1 | 17 AUBURN GRESHAM 17 AUBURN GRESHAM | Unverified Unverified | - |
| 20-30-215-041-0000 | 7242 S ASHLAND AVE | Owned by City - | C2-2 | 17 WEST ENGLEWOOD | Unverified | |
| 20-28-314-018-0000 | 7708 S EMERALD AVE | Owned by City - | RS-3 | 17 AUBURN GRESHAM | Unverified | - |
| 20-28-407-006-0000 | 7631 S STEWART AVE | Owned by City - | RT-4 | 17 GREATER GRAND CROSSING | Unverified | |
| 20-32-202-001-0000 | 1059 W 79TH ST | Owned by City - | RM-6 | 17 AUBURN GRESHAM | Unverified | - |
| 20-20-315-028-0000 | 6820 S RACINE AVE | Owned by City - | B1-1 | 17 WEST ENGLEWOOD | Unverified | - |
| 20-20-325-039-0000 20-29-126-023-0000 | 1512 W 71ST ST 1452 W 74TH ST | Owned by City - Owned by City - | RS-3 RS-2 | 17 WEST ENGLEWOOD 17 WEST ENGLEWOOD | Partially Verified Verified | 10/20/1994 - |
| 20-19-417-019-0000 | 6951 S WINCHESTER AVE | Owned by City - | RS-3 | 17 WEST ENGLEWOOD | Verified | 8/10/1983 - |
| 20-29-423-025-0000 | 7754 S HALSTED ST | Owned by City - | B3-1 | 17 AUBURN GRESHAM | Verified | 7/31/1992 - |
| 20-29-304-017-0000 | 7657 S ASHLAND AVE | Owned by City - | B3-1 | 17 AUBURN GRESHAM | Verified | 1/15/2004 - |
| 20-19-424-036-0000 | 7026 S WINCHESTER AVE | Owned by City - | RS-3 | 17 WEST ENGLEWOOD | Verified | 3/25/1996 - |
| 20-28-318-009-0000 | 7717 S FIELDING AVE | Owned by City - | RT-4 | 17 GREATER GRAND CROSSING | Unverified | - |
| 20-28-318-013-0000 20-29-408-012-0000 | 7731 S FIELDING AVE 7637 S RACINE AVE | Owned by City - Owned by City - | RT-4 | 17 GREATER GRAND CROSSING 17 AUBURN GRESHAM | Unverified Unverified | - |
| 20-29-408-012-0000 | 7717 S NORMAL AVE | Owned by City - | B1-1 RT-4 | 17 GREATER GRAND CROSSING | Unverified | |
| 20-28-319-017-0000 | 7759 S NORMAL AVE | Owned by City - | RT-4 | 17 GREATER GRAND CROSSING | Unverified | - |
| 20-28-321-003-0000 | 7807 S HALSTED ST | Owned by City - | B1-3 | 17 AUBURN GRESHAM | Partially Verified | 3/26/2002 - |
| 20-32-202-002-0000 | 1057 W 79TH ST | Owned by City - | RM-6 | 17 AUBURN GRESHAM | Unverified | - |
| 20-31-203-025-0000 | 7914 S WOOD ST | Owned by City - | RT-4 | 17 AUBURN GRESHAM | Unverified | - |
| 20-20-310-048-0000 20-19-413-039-0000 | 6820 S BISHOP ST 1714 W 69TH ST | Owned by City - Owned by City - | RS-3 RS-3 | 17 WEST ENGLEWOOD 17 WEST ENGLEWOOD | Unverified Unverified | ÷ . |
| 20-19-413-039-0000 | 1714 W 691H ST 1801 W 69TH ST | Owned by City - | RS-3 | 17 WEST ENGLEWOOD 17 WEST ENGLEWOOD | Unverified | |
| | • | 9 - 9 | | | | |

| 20-19-422-032-0000 20-19-424-041-0000 20-29-321-031-0000 | | | | | | |
|-------------------------------------------------------------------------------------------------------------------------------------------------------------------------------------------------------------------------------------------------------------------------------------------------------------------------------------------------------------------------------------------------------------------------------------------------------------------------------------------------------------------------------------------------------------------------------------------------------------------------------------------------------------------------------------------------------------------------------------------------------------------------------------------------------------------------------------------------------------------------------------------------------------------------------------------------------------------------------------------------------------------------------------------------------------------------------------------------------------------------------------------------------------------------------------------------------------------------------------------------|--------------------------------------------------------------------------------------------------------------------------------------------------------------------------------------------------------------------------------------------------------------------------------------------------------------------------------------------------------------------------------------------------------------------------------------------------------------------------------------------------------------------------------------------------------------------------------------------------------------------------------------------------------------------------------------------------------------------------------------------------------------------------------------------------------------------------------------------------------------------------------------------------------------------------------------------------------------------------------------------------------------------------------------------------------------------------------------------------------------------------------------------------------------------------------------------------------------------------------------------------------------------------------------------------------------------------------------------------------------------------------------------------------------------------------------------------------------------------------------------------------------------------------------------------------------------------------------------------------------------------------------------------------------------------------------------------------------------------------------------------------------------------------------------------------------------------------------------------------------------------------------------------------------------------------------------------------------------------------------------------------------------------------------------------------------------------------------------------------------------------------|---------------------------------------------------------------------------------------------------------------------------------------------------------------------------------------------------------------------------------------------------------------------------------------------------------------------------------------------------------------------------------------------------------------------------------------------------------------------------------------------------------------------------------------------------------------------------------------------------------------------------------------------------------------------------------------------------------------------------------------------------------------------------------------------------------------------------------------------------------------------------------------------------------------------------------------------------------------------------------------------------------------------------------------------------------------------------------------------------------------------------------------------------------------------------------------------------------------------------------------------------------------------------------------------------------------------------|----------------------------------------------------------------------------------------------------------------------------------------------------------------------------------------------------------------------------------------------------------------------------------------------|--------------------------------------------------------------------------------------------------------------------------------------------------------------------------------------------------------------------------------------------------------------------------------------------------------------------------------------------------------------------------------------------------------------------------------------------------------------------------------------------------------------------------------------------------------------------------------------------------------------------------------------------------------------------------------------------------------------------------------------------------------------------------------------------------------------------------------------------------------------------------------------------------------------------------------------------------------------------------------------------------------------------------------------------------------------------------------------------------------------------------------------------------------------------------------------------------------------------------------------------------------------------------------------------------------------------------------------------------------------------------------------------------------------------------------------------------------------------------------------------------------------------------------------------------------------------------------------------------------------------------------------------------------------------------------------------------------------------------------------------------------------------------------------------------------------------------------------------------------------------------------------------------------------------------------------------------------------------------------------------------------------------------------------------------------------------------------------------------------------------------------|---------------------------------------------------------------------------------------------------------------------------------------------------------------------------------------------------------------------------------------------------------------------------------------------------------------------------------------------------------------------------------------------------------------------------------------------------------------------------------------------------------------------------------------------------------------------------------------------------------------------------------------------------------------------------------------------------------------------------------------------------------------------------------------------------------------------------------------------|------------------------------|
| 20-29-321-031-0000 | 6924 S MARSHFIELD AVE | Owned by City - | RS-3 | 17 WEST ENGLEWOOD | Unverified - | |
| | 7040 S WINCHESTER AVE | Owned by City - | RS-3 | 17 WEST ENGLEWOOD | Unverified - | |
| 20 20 224 022 0000 | 7840 S THROOP ST | Owned by City - | RS-3 | 17 AUBURN GRESHAM | Unverified - | |
| 20-30-224-032-0000 20-29-315-016-0000 | 1635 W 74TH ST 7749 S ADA ST | Owned by City - | M2-2 RS-3 | 17 WEST ENGLEWOOD 17 AUBURN GRESHAM | Verified Unverified | 4/1/2002 - |
| 20-29-313-016-0000 | 7411 S PEORIA ST | Owned by City - Owned by City - | RS-3 | 17 ENGLEWOOD | Verified | 1/13/1995 - |
| 20-28-318-003-0000 | 7705 S FIELDING AVE | Owned by City - | RT-4 | 17 GREATER GRAND CROSSING | Verified | 10/23/1979 - |
| 20-32-103-007-0000 | 1405 W 79TH ST | Owned by City - | B1-1 | 17 AUBURN GRESHAM | Verified | 8/16/1999 - |
| 20-19-327-021-0000 | 2009 W 69TH ST | Owned by City - | RS-3 | 17 WEST ENGLEWOOD | Verified | 10/22/2007 - |
| 20-28-321-010-0000 | 7829 S HALSTED ST | Owned by City - | B1-3 | 17 AUBURN GRESHAM | Partially Verified | ,, |
| 20-29-221-019-0000 | 7347 S SANGAMON ST | Owned by City - | RS-3 | 17 ENGLEWOOD | Unverified | _ |
| 20-33-100-031-0000 | 7934 S EMERALD AVE | Owned by City - | B1-2 | 17 AUBURN GRESHAM | Verified | 4/28/1994 - |
| 20-33-100-015-0000 | 7953 S HALSTED ST | Owned by City - | B1-1 | 17 AUBURN GRESHAM | Verified | 4/15/2005 - |
| 20-19-327-017-0000 | 2019 W 69TH ST | Owned by City - | RS-2 | 17 WEST ENGLEWOOD | Verified | 11/15/2010 - |
| 20-29-132-060-0000 | 7420 S RACINE AVE | Owned by City - | B1-1 | 17 WEST ENGLEWOOD | Unverified | |
| 20-28-319-026-0000 | 436 W WINNECONNA PKWY | Owned by City - | RT-4 | 17 GREATER GRAND CROSSING | Unverified - | |
| 20-32-105-003-0000 | 1311 W 79TH ST | Owned by City - | B1-2 | 17 AUBURN GRESHAM | Unverified - | |
| 20-28-321-012-0000 | 7839 S HALSTED ST | Owned by City - | B1-3 | 17 AUBURN GRESHAM | Unverified | |
| 20-33-104-005-0000 | 7910 S PARNELL AVE | Owned by City - | RS-3 | 17 CHATHAM | Unverified - | |
| 20-30-122-032-0000 | 7320 S DAMEN AVE | Owned by City - | RS-2 | 17 WEST ENGLEWOOD | Unverified - | |
| 20-20-307-029-0000 | 6758 S RACINE AVE | Owned by City - | RS-3 | 17 WEST ENGLEWOOD | Unverified | |
| 20-20-310-008-0000 | 6821 S LAFLIN ST | Owned by City - | RS-3 | 17 WEST ENGLEWOOD | Onvermed | |
| 20-19-410-040-0000 20-19-415-032-0000 | 1848 W 69TH ST 6824 S ASHLAND AVE | Owned by City - Owned by City - | RS-3 B3-2 | 17 WEST ENGLEWOOD 17 WEST ENGLEWOOD | Unverified - | - |
| 20-19-417-032-0000 | 6959 S WINCHESTER AVE | Owned by City - | RS-3 | 17 WEST ENGLEWOOD 17 WEST ENGLEWOOD | Unverified - | - |
| 20-19-417-022-0000 | 6921 S PAULINA ST | Owned by City - | RS-3 | 17 WEST ENGLEWOOD 17 WEST ENGLEWOOD | Unverified - | - |
| 20-19-422-031-0000 | 6922 S MARSHFIELD AVE | Owned by City - | RS-3 | 17 WEST ENGLEWOOD | Unverified | |
| 20-20-304-010-0000 | 6715 S LOOMIS BLVD | Owned by City - | RS-3 | 17 WEST ENGLEWOOD | Unverified | _ |
| 20-20-311-034-0000 | 6844 S LOOMIS BLVD | Owned by City - | RS-3 | 17 WEST ENGLEWOOD | Verified | 1/23/2006 - |
| 20-28-319-011-0000 | 7747 S NORMAL AVE | Owned by City - | RT-4 | 17 GREATER GRAND CROSSING | Verified | 7/7/1998 - |
| 20-20-307-006-0000 | 6741 S ELIZABETH ST | Owned by City - | RS-3 | 17 WEST ENGLEWOOD | Partially Verified | 9/9/2008 - |
| 20-20-315-029-0000 | 6822 S RACINE AVE | Owned by City - | B1-1 | 17 WEST ENGLEWOOD | Verified | 1/31/2006 - |
| 20-28-318-032-0000 | 7738 S NORMAL AVE | Owned by City - | RT-4 | 17 GREATER GRAND CROSSING | Unverified | |
| 20-28-319-014-0000 | 7755 S NORMAL AVE | Owned by City - | RT-4 | 17 GREATER GRAND CROSSING | Unverified | |
| 20-32-103-006-0000 | 1407 W 79TH ST | Owned by City - | B1-1 | 17 AUBURN GRESHAM | Verified | 6/18/1999 - |
| 20-28-414-021-0000 | 7734 S VINCENNES AVE | Owned by City - | C1-2 | 17 GREATER GRAND CROSSING | Unverified | |
| 20-32-202-030-0000 | 7956 S CARPENTER ST | Owned by City - | RT-4 | 17 AUBURN GRESHAM | Unverified - | |
| 20-29-124-006-0000 | 1269 W 73RD ST | Owned by City - | RS-2 | 17 WEST ENGLEWOOD | Unverified - | |
| 20-29-124-035-0000 | 1262 W 73RD PL | Owned by City - | RS-2 | 17 WEST ENGLEWOOD | Onvermed | |
| 20-33-112-042-0000 | 512 W 81ST ST | Owned by City - | RS-3 | 17 CHATHAM | Unverified - | |
| 20-30-400-001-0000 | 7503 S DAMEN AVE | Owned by City - | M2-2 | 17 AUBURN GRESHAM | Onvermed | |
| 20-30-423-005-0000 | 7717 S HONORE ST | Owned by City - | RS-2 | 17 AUBURN GRESHAM | Unverified - | |
| 20-19-322-001-0000 | 2323 W 69TH ST | Owned by City - | B3-1 | 17 CHICAGO LAWN | Unverified | |
| 20-19-408-021-0000 | 6806 S WINCHESTER AVE | Owned by City - | RS-3 | 17 WEST ENGLEWOOD | Unverified - | |
| 20-20-318-029-0000 | 6934 S BISHOP ST | Owned by City - | RS-3 | 17 WEST ENGLEWOOD | | - |
| 20-19-413-040-0000 | 1712 W 69TH ST | Owned by City - | RS-3 RS-3 | 17 WEST ENGLEWOOD 17 WEST ENGLEWOOD | Unverified - | - |
| 20-19-413-041-0000 20-20-314-032-0000 | 1710 W 69TH ST 6830 S ELIZABETH ST | Owned by City - Owned by City - | RS-3 | 17 WEST ENGLEWOOD 17 WEST ENGLEWOOD | Unverified - | - |
| 20-19-422-002-0000 | 1655 W 69TH ST | Owned by City - | RS-3 | 17 WEST ENGLEWOOD | Unverified | |
| 20-19-311-036-0000 | 6844 S OAKLEY AVE | Owned by City - | RS-2 | 17 CHICAGO LAWN | Verified | 5/31/2017 - |
| 20-29-430-027-0000 | 858 W 79TH ST | Owned by City - | B1-2 | 17 AUBURN GRESHAM | Unverified | ,, |
| 20-29-430-030-0000 | 842 W 79TH ST | Owned by City - | B1-2 | 17 AUBURN GRESHAM | Unverified | _ |
| 20-29-229-029-0000 | 7428 S GREEN ST | Owned by City - | RS-3 | 17 ENGLEWOOD | Verified | 10/22/1979 - |
| 20-19-327-020-0000 | 2011 W 69TH ST | Owned by City - | RS-3 | 17 WEST ENGLEWOOD | Verified | 10/22/2007 - |
| 20-29-423-030-0000 | 7720 S HALSTED ST | Owned by City - | B3-1 | 17 AUBURN GRESHAM | Verified | 12/31/2003 - |
| 20-33-100-013-0000 | 7937 S HALSTED ST | Owned by City - | B1-1 | 17 AUBURN GRESHAM | Verified | 6/15/1999 - |
| 20 22 100 017 0000 | 7957 S HALSTED ST | Owned by City - | B1-1 | 17 AUBURN GRESHAM | Verified | 12/28/1999 - |
| 20-33-100-017-0000 | 7337 3111123123 31 | | | | Varified | |
| 20-33-100-017-0000 20-19-327-018-0000 | 2015 W 69TH ST | Owned by City - | RS-3 | 17 WEST ENGLEWOOD | Verified | 11/15/2010 - |
| | | | RS-3 RS-3 | 17 WEST ENGLEWOOD 17 WEST ENGLEWOOD | Verified | 11/15/2010 - 10/11/2017 - |
| 20-19-327-018-0000 20-20-306-011-0000 20-28-319-006-0000 | 2015 W 69TH ST 6723 S THROOP ST 7725 S NORMAL AVE | Owned by City - Owned by City - Owned by City - | RS-3 RT-4 | 17 WEST ENGLEWOOD 17 GREATER GRAND CROSSING | Verified Unverified | |
| 20-19-327-018-0000 20-20-306-011-0000 20-28-319-006-0000 20-28-320-013-0000 | 2015 W 69TH ST 6723 S THROOP ST 7725 S NORMAL AVE 412 W WINNECONNA PKWY | Owned by City - Owned by City - Owned by City - Owned by City - | RS-3 RT-4 RT-4 | 17 WEST ENGLEWOOD 17 GREATER GRAND CROSSING 17 GREATER GRAND CROSSING | Verified Unverified Unverified | |
| 20-19-327-018-0000 20-20-306-011-0000 20-28-319-006-0000 20-28-320-013-0000 20-28-321-008-0000 | 2015 W 69TH ST 6723 S THROOP ST 7725 S NORMAL AVE 412 W WINNECONNA PKWY 7821 S HALSTED ST | Owned by City - | RS-3 RT-4 RT-4 B1-3 | 17 WEST ENGLEWOOD 17 GREATER GRAND CROSSING 17 GREATER GRAND CROSSING 17 AUBURN GRESHAM | Verified Unverified Unverified Unverified | |
| 20-19-327-018-0000 20-20-306-011-0000 20-28-319-006-0000 20-28-320-013-0000 20-28-321-008-0000 20-32-105-004-0000 | 2015 W 69TH ST 6723 S THROOP ST 7725 S NORMAL AVE 412 W WINNECONNA PKWY 7821 S HALSTED ST 1319 W 79TH ST | Owned by City - | RS-3 RT-4 RT-4 B1-3 B1-2 | 17 WEST ENGLEWOOD 17 GREATER GRAND CROSSING 17 GREATER GRAND CROSSING 17 AUBURN GRESHAM 17 AUBURN GRESHAM | Verified Unverified Unverified Unverified Unverified | |
| 20-19-327-018-0000 20-20-306-011-0000 20-28-319-006-0000 20-28-320-013-0000 20-28-321-008-0000 20-32-105-004-0000 20-33-101-012-0000 | 2015 W 69TH ST 6723 S THROOP ST 7725 S NORMAL AVE 412 W WINNECONNA PKWY 7821 S HALSTED ST 1319 W 79TH ST 7925 S EMERALD AVE | Owned by City - | RS-3 RT-4 RT-4 B1-3 B1-2 RS-3 | 17 WEST ENGLEWOOD 17 GREATER GRAND CROSSING 17 GREATER GRAND CROSSING 17 AUBURN GRESHAM 17 AUBURN GRESHAM 17 AUBURN GRESHAM | Verified Unverified Unverified Unverified Unverified Unverified Unverified | |
| 20-19-327-018-0000 20-20-306-011-0000 20-28-319-006-0000 20-28-320-013-0000 20-32-105-004-0000 20-33-101-012-0000 20-28-312-009-0000 | 2015 W 69TH ST 6723 S THROOP ST 7725 S NORMAL AVE 412 W WINNECONNA PKWY 7821 S HALSTED ST 1319 W 79TH ST 7925 S EMERALD AVE 7641 S NORMAL AVE | Owned by City - | RS-3 RT-4 RT-4 B1-3 B1-2 RS-3 RT-4 | 17 WEST ENGLEWOOD 17 GREATER GRAND CROSSING 17 GREATER GRAND CROSSING 17 AUBURN GRESHAM 17 AUBURN GRESHAM 17 AUBURN GRESHAM 17 GREATER GRAND CROSSING | Verified Unverified Unverified Unverified Unverified Unverified Unverified Unverified | |
| 20-19-327-018-0000 20-20-306-011-0000 20-28-319-006-0000 20-28-320-013-0000 20-28-321-008-0000 20-32-105-004-0000 20-33-101-012-0000 20-28-312-009-0000 20-29-115-009-0000 | 2015 W 69TH ST 6723 S THROOP ST 7725 S NORMAL AVE 412 W WINNECONNA PKWY 7821 S HALSTED ST 1319 W 79TH ST 7925 S EMERALD AVE 7641 S NORMAL AVE 7257 S ASHLAND AVE | Owned by City | RS-3 RT-4 RT-4 B1-3 B1-2 RS-3 RT-4 B3-1 | 17 WEST ENGLEWOOD 17 GREATER GRAND CROSSING 17 GREATER GRAND CROSSING 17 AUBURN GRESHAM 17 AUBURN GRESHAM 17 AUBURN GRESHAM 17 GUBURN GRESHAM 17 GREATER GRAND CROSSING 17 WEST ENGLEWOOD | Verified Unverified Unverified Unverified Unverified Unverified Unverified Unverified Unverified | |
| 20-19-327-018-0000 20-20-306-011-0000 20-28-319-006-0000 20-28-321-008-0000 20-28-321-008-0000 20-33-101-012-0000 20-33-101-012-0000 20-28-312-009-0000 20-33-112-018-0000 | 2015 W 69TH ST 6723 S THROOP ST 7725 S NORMAL AVE 412 W WINNECONNA PKWY 7821 S HALSTED ST 1319 W 79TH ST 7925 S EMERALD AVE 7641 S NORMAL AVE 7257 S ASHLAND AVE 8039 S PARNELL AVE | Owned by City | RS-3 RT-4 RT-4 B1-3 B1-2 RS-3 RT-4 B3-1 RS-3 | 17 WEST ENGLEWOOD 17 GREATER GRAND CROSSING 17 GREATER GRAND CROSSING 17 AUBURN GRESHAM 17 AUBURN GRESHAM 17 AUBURN GRESHAM 17 GREATER GRAND CROSSING 17 WEST ENGLEWOOD 17 CHATHAM | Verified Unverified | |
| 20-19-327-018-0000 20-20-306-011-0000 20-28-319-006-0000 20-28-320-013-0000 20-28-321-008-0000 20-32-105-004-0000 20-33-101-012-0000 20-28-312-009-0000 20-29-115-009-0000 20-29-115-018-0000 20-29-129-031-0000 | 2015 W 69TH ST 6723 S THROOP ST 7725 S NORMAL AVE 412 W WINNECONNA PKWY 7821 S HALSTED ST 1319 W 79TH ST 7925 S EMERALD AVE 7641 S NORMAL AVE 7257 S ASHLAND AVE 8039 S PARNELL AVE 1272 W 74TH ST | Owned by City - | RS-3 RT-4 RT-4 B1-3 B1-2 RS-3 RT-4 B3-1 RS-3 RS-2 | 17 WEST ENGLEWOOD 17 GREATER GRAND CROSSING 17 GREATER GRAND CROSSING 17 AUBURN GRESHAM 17 AUBURN GRESHAM 17 AUBURN GRESHAM 17 GREATER GRAND CROSSING 17 WEST ENGLEWOOD 17 CHATHAM 17 WEST ENGLEWOOD | Verified Unverified | |
| 20-19-327-018-0000 20-20-306-011-0000 20-28-319-006-0000 20-28-320-013-0000 20-28-321-008-0000 20-32-105-004-0000 20-33-101-012-0000 20-28-312-009-0000 20-28-112-009-0000 20-33-112-018-0000 20-29-115-009-0000 20-29-130-0000 20-29-130-0000 20-29-130-0000 | 2015 W 69TH ST 6723 S THROOP ST 7725 S NORMAL AVE 412 W WINNECONNA PKWY 7821 S HALSTED ST 1319 W 79TH ST 7925 S EMERALD AVE 7641 S NORMAL AVE 7257 S ASHLAND AVE 8039 S PARNELL AVE 1272 W 74TH ST 6814 S ELIZABETH ST | Owned by City | RS-3 RT-4 RT-4 B1-3 B1-2 RS-3 RT-4 B3-1 RS-3 RS-2 RS-3 | 17 WEST ENGLEWOOD 17 GREATER GRAND CROSSING 17 GREATER GRAND CROSSING 17 AUBURN GRESHAM 17 AUBURN GRESHAM 17 AUBURN GRESHAM 17 GREATER GRAND CROSSING 17 WEST ENGLEWOOD 17 WEST ENGLEWOOD 17 WEST ENGLEWOOD | Verified Unverified | |
| 20-19-327-018-0000 20-20-306-011-0000 20-28-319-006-0000 20-28-320-013-0000 20-28-321-008-0000 20-32-105-004-0000 20-33-101-012-0000 20-28-312-009-0000 20-29-115-009-0000 20-29-115-018-0000 20-29-129-031-0000 | 2015 W 69TH ST 6723 S THROOP ST 7725 S NORMAL AVE 412 W WINNECONNA PKWY 7821 S HALSTED ST 1319 W 79TH ST 7925 S EMERALD AVE 7641 S NORMAL AVE 7257 S ASHLAND AVE 8039 S PARNELL AVE 1272 W 74TH ST | Owned by City - | RS-3 RT-4 RT-4 B1-3 B1-2 RS-3 RT-4 B3-1 RS-3 RS-2 | 17 WEST ENGLEWOOD 17 GREATER GRAND CROSSING 17 GREATER GRAND CROSSING 17 AUBURN GRESHAM 17 AUBURN GRESHAM 17 AUBURN GRESHAM 17 GREATER GRAND CROSSING 17 WEST ENGLEWOOD 17 CHATHAM 17 WEST ENGLEWOOD | Verified Unverified | |
| 20-19-327-018-0000 20-20-306-011-0000 20-28-319-006-0000 20-28-321-008-0000 20-32-105-004-0000 20-32-105-004-0000 20-32-115-009-0000 20-29-115-009-0000 20-29-115-010-0000 20-29-129-031-0000 20-29-129-031-0000 20-20-314-026-0000 20-20-315-010-0000 20-20-315-010-0000 | 2015 W 69TH ST 6723 S THROOP ST 7725 S NORMAL AVE 412 W WINNECONNA PKWY 7821 S HALSTED ST 1319 W 79TH ST 7925 S EMERALD AVE 7641 S NORMAL AVE 7257 S ASHLAND AVE 8039 S PARNELL AVE 1272 W 74TH ST 6814 S ELIZABETH ST 6827 S ELIZABETH ST 1214 W 69TH ST | Owned by City | RS-3 RT-4 RT-4 B1-3 B1-2 RS-3 RT-4 B3-1 RS-3 RS-2 RS-3 | 17 WEST ENGLEWOOD 17 GREATER GRAND CROSSING 17 GREATER GRAND CROSSING 17 AUBURN GRESHAM 17 AUBURN GRESHAM 17 AUBURN GRESHAM 17 GREATER GRAND CROSSING 17 WEST ENGLEWOOD 17 CHATHAM 17 WEST ENGLEWOOD | Verified Unverified | |
| 20-19-327-018-0000 20-20-306-011-0000 20-28-319-006-0000 20-28-321-008-0000 20-28-321-008-0000 20-33-101-012-0000 20-33-101-012-0000 20-28-312-009-0000 20-33-112-018-0000 20-39-115-019-0000 20-29-115-019-0000 20-20-315-010-0000 20-20-315-010-0000 | 2015 W 69TH ST 6723 S THROOP ST 7725 S NORMAL AVE 412 W WINNECONNA PKWY 7821 S HALSTED ST 1319 W 79TH ST 7925 S EMERALD AVE 7641 S NORMAL AVE 7257 S ASHLAND AVE 8039 S PARNELL AVE 1272 W 74TH ST 6814 S ELIZABETH ST 6827 S ELIZABETH ST | Owned by City | RS-3 RT-4 RT-4 B1-3 B1-2 RS-3 RT-4 B3-1 RS-3 RS-2 RS-3 RS-3 | 17 WEST ENGLEWOOD 17 GREATER GRAND CROSSING 17 GREATER GRAND CROSSING 17 AUBURN GRESHAM 17 AUBURN GRESHAM 17 AUBURN GRESHAM 17 GREATER GRAND CROSSING 17 WEST ENGLEWOOD 17 CHATHAM 17 WEST ENGLEWOOD 17 WEST ENGLEWOOD 17 WEST ENGLEWOOD | Verified Unverified | |
| 20-19-327-018-0000 20-20-306-011-0000 20-28-319-006-0000 20-28-320-013-0000 20-28-321-008-0000 20-38-310-1012-0000 20-33-101-012-0000 20-28-312-009-0000 20-28-312-009-0000 20-29-115-009-0000 20-29-15-009-0000 20-29-15-010-0000 20-20-315-010-0000 20-20-315-010-0000 20-20-315-010-0000 20-20-315-020-0000 20-19-422-008-0000 | 2015 W 69TH ST 6723 S THROOP ST 7725 S NORMAL AVE 412 W WINNECONNA PKWY 7821 S HALSTED ST 1319 W 79TH ST 7925 S EMERALD AVE 7641 S NORMAL AVE 7257 S ASHLAND AVE 8039 S PARNELL AVE 1272 W 74TH ST 6827 S ELIZABETH ST 1214 W 69TH ST | Owned by City | RS-3 RT-4 RT-4 B1-3 B1-2 RS-3 RT-4 B3-1 RS-3 RS-2 RS-3 RS-3 RS-3 | 17 WEST ENGLEWOOD 17 GREATER GRAND CROSSING 17 GREATER GRAND CROSSING 17 AUBURN GRESHAM 17 AUBURN GRESHAM 17 AUBURN GRESHAM 17 GREATER GRAND CROSSING 17 WEST ENGLEWOOD 17 CHATHAM 17 WEST ENGLEWOOD | Verified Unverified | |
| 20-19-327-018-0000 20-20-306-011-0000 20-28-319-006-0000 20-28-321-008-0000 20-28-321-008-0000 20-33-101-012-0000 20-33-101-012-0000 20-33-112-018-0000 20-33-112-018-0000 20-29-115-009-0000 20-20-315-010-0000 20-20-315-010-0000 20-20-315-010-0000 20-20-315-010-0000 20-20-315-010-0000 20-20-315-010-0000 20-20-315-010-0000 20-20-315-010-0000 20-20-315-010-0000 20-20-305-020-00000 20-20-305-020-00000 | 2015 W 69TH ST 6723 S THROOP ST 7725 S NORMAL AVE 412 W WINNECONNA PKWY 7821 S HALSTED ST 1319 W 79TH ST 7925 S EMERALD AVE 7641 S NORMAL AVE 2725 Y ASHLAND AVE 8039 S PARNELL AVE 1272 W 74TH ST 6821 S ELIZABETH ST 1214 W 69TH ST 1641 W 69TH ST 6741 S ADA ST | Owned by City | RS-3 RT-4 RT-4 B1-3 B1-2 RS-3 RT-4 B3-1 RS-3 RS-2 RS-3 RS-3 RS-3 RS-3 | 17 WEST ENGLEWOOD 17 GREATER GRAND CROSSING 17 GREATER GRAND CROSSING 17 AUBURN GRESHAM 17 AUBURN GRESHAM 17 AUBURN GRESHAM 17 GREATER GRAND CROSSING 17 WEST ENGLEWOOD 17 CHATHAM 17 WEST ENGLEWOOD | Verified Unverified | 10/11/2017 |
| 20-19-327-018-0000 20-20-306-011-0000 20-28-319-006-0000 20-28-321-008-0000 20-32-105-004-0000 20-32-105-004-0000 20-32-115-009-0000 20-29-115-009-0000 20-29-112-018-0000 20-29-129-031-0000 20-20-314-026-0000 20-20-315-010-0000 20-20-315-010-0000 20-20-315-010-0000 20-20-315-010-0000 20-20-315-010-0000 20-20-315-010-0000 20-20-315-010-0000 20-20-315-010-0000 20-20-315-010-0000 | 2015 W 69TH ST 6723 S THROOP ST 7725 S NORMAL AVE 412 W WINNECONNA PKWY 7821 S HALSTED ST 1319 W 79TH ST 7925 S EMERALD AVE 7641 S NORMAL AVE 7257 S ASHLAND AVE 8039 S PARNELL AVE 1272 W 74TH ST 6814 S ELIZABETH ST 1214 W 69TH ST 1641 W 69TH ST 16741 S ADA ST 852 W 79TH ST | Owned by City | RS-3 RT-4 B1-3 B1-2 RS-3 RT-4 B3-1 RS-3 RS-2 RS-3 RS-3 RS-3 RS-3 RS-3 RS-3 RS-3 RS-3 | 17 WEST ENGLEWOOD 17 GREATER GRAND CROSSING 17 GREATER GRAND CROSSING 17 AUBURN GRESHAM 17 AUBURN GRESHAM 17 AUBURN GRESHAM 17 GREATER GRAND CROSSING 17 WEST ENGLEWOOD 17 CHATHAM 17 WEST ENGLEWOOD 17 AUBURN GRESHAM | Verified Unverified | 10/11/2017 |
| 20-19-327-018-0000 20-20-306-011-0000 20-28-319-006-0000 20-28-320-013-0000 20-28-321-008-0000 20-32-310-0000 20-33-101-012-0000 20-33-101-012-0000 20-29-115-009-0000 20-33-112-018-0000 20-20-315-010-0000 20-20-315-010-0000 20-20-315-00000 20-20-315-000000 20-20-315-00000 20-20-315-00000 20-20-315-00000 20-20-315-00000 20-20-315-00000 20-20-315-00000 20-20-315-00000 20-20-315-00000 20-20-315-00000 20-20-315-00000 20-20-315-00000 20-20-315-00000 20-20-315-00000 20-20-315-00000 20-20-315-00000 20-20-315-00000 20-20-315-00000 20-20-315-00000 20-20-315-00000 20-20-315-00000 20-20-315-00000 20-20-315-00000 20-20-315-00000 20-20-315-00000 | 2015 W 69TH ST 6723 S THROOP ST 7725 S NORMAL AVE 412 W WINNECONNA PKWY 7821 S HALSTED ST 1319 W 79TH ST 7925 S EMERALD AVE 7641 S NORMAL AVE 8039 S PARNELL AVE 1272 W 74TH ST 6814 S ELIZABETH ST 6827 S ELIZABETH ST 1641 W 69TH ST 1641 W 69TH ST 1641 W 69TH ST 838 W 79TH ST 838 W 79TH ST 334 W 79TH ST 7719 S FIELDING AVE | Owned by City | RS-3 RT-4 B1-3 B1-2 RS-3 RT-4 B3-1 RS-3 RS-2 RS-3 RS-3 RS-3 RS-3 RS-3 RS-3 RS-3 RS-3 | 17 WEST ENGLEWOOD 17 GREATER GRAND CROSSING 17 GREATER GRAND CROSSING 17 GREATER GRAND CROSSING 17 AUBURN GRESHAM 17 AUBURN GRESHAM 17 GREATER GRAND CROSSING 17 WEST ENGLEWOOD 17 CHATHAM 17 WEST ENGLEWOOD 17 AUBURN GRESHAM 17 AUBURN GRESHAM 17 AUBURN GRESHAM 17 GREATER GRAND CROSSING | Verified Unverified | 10/11/2017 |
| 20-19-327-018-0000 20-20-306-011-0000 20-28-319-006-0000 20-28-320-013-0000 20-28-321-008-0000 20-33-101-012-0000 20-33-101-012-0000 20-33-112-018-0000 20-33-112-018-0000 20-29-115-009-0000 20-20-315-010-0000 20-20-315-010-0000 20-20-315-010-0000 20-20-315-010-0000 20-20-315-010-0000 20-20-315-010-0000 20-20-315-010-0000 20-20-315-010-0000 20-20-315-010-0000 20-20-315-010-0000 20-20-315-010-0000 20-20-315-010-0000 20-20-315-010-0000 20-20-315-010-0000 20-20-315-010-0000 20-20-315-010-0000 20-20-315-010-0000 20-20-315-010-0000 20-20-315-010-0000 20-20-315-010-0000 20-20-315-010-0000 20-20-315-010-0000 | 2015 W 69TH ST 6723 S THROOP ST 7725 S NORMAL AVE 412 W WINNECONNA PKWY 7821 S HALSTED ST 1319 W 79TH ST 7925 S EMERALD AVE 7641 S NORMAL AVE 8039 S PARNELL AVE 8039 S PARNELL AVE 1272 W 74TH ST 6814 S ELIZABETH ST 1214 W 69TH ST 1641 W 69TH ST 1641 W 69TH ST 6741 S ADA ST 852 W 79TH ST 838 W 79TH ST 938 W 79TH ST | Owned by City | RS-3 RT-4 B1-3 B1-2 RS-3 RT-4 B3-1 RS-3 RS-3 RS-3 RS-3 RS-3 RS-3 B1-2 B1-2 | 17 WEST ENGLEWOOD 17 GREATER GRAND CROSSING 17 GREATER GRAND CROSSING 17 AUBURN GRESHAM 17 AUBURN GRESHAM 17 AUBURN GRESHAM 17 GREATER GRAND CROSSING 17 WEST ENGLEWOOD 17 CHATHAM 17 WEST ENGLEWOOD 17 AUBURN GRESHAM 17 AUBURN GRESHAM 17 AUBURN GRESHAM 17 GREATER GRAND CROSSING 17 WEST ENGLEWOOD | Verified Unverified | 10/11/2017 |
| 20-19-327-018-0000 20-20-306-011-0000 20-28-319-006-0000 20-28-320-013-0000 20-28-321-008-0000 20-33-101-012-0000 20-33-101-012-0000 20-33-112-018-0000 20-33-112-018-0000 20-29-115-009-0000 20-29-115-010-0000 20-20-315-010-0000 20-20-315-010-0000 20-20-315-010-0000 20-20-315-010-0000 20-20-315-010-0000 20-20-315-010-0000 20-29-430-028-0000 20-29-430-028-0000 20-29-438-010-0000 20-29-438-010-0000 20-29-438-010-0000 20-29-438-010-0000 20-29-438-010-0000 20-29-438-010-0000 20-29-438-010-0000 20-29-438-010-0000 20-29-438-010-0000 20-29-438-010-0000 20-29-438-010-0000 20-29-438-010-0000 20-29-438-010-0000 | 2015 W 69TH ST 6723 S THROOP ST 7725 S NORMAL AVE 412 W WINNECONNA PKWY 7821 S HALSTED ST 1319 W 79TH ST 7925 S EMERALD AVE 7641 S NORMAL AVE 8039 S PARNELL AVE 8039 S PARNELL AVE 1272 W 74TH ST 6814 S EUZABETH ST 6814 S EUZABETH ST 1214 W 69TH ST 1641 W 69TH ST 16741 S ADA ST 852 W 79TH ST 838 W 79TH ST 934 W 79TH ST | Owned by City | RS-3 RT-4 B1-3 B1-2 RS-3 RT-4 B3-1 RS-3 RS-3 RS-3 RS-3 RS-3 B1-2 B1-2 RT-4 M2-2 RT-4 | 17 WEST ENGLEWOOD 17 GREATER GRAND CROSSING 17 GREATER GRAND CROSSING 17 AUBURN GRESHAM 17 AUBURN GRESHAM 17 AUBURN GRESHAM 17 GREATER GRAND CROSSING 17 WEST ENGLEWOOD 17 CHATHAM 17 WEST ENGLEWOOD 17 AUBURN GRESHAM 17 AUBURN GRESHAM 17 AUBURN GRESHAM 17 GREATER GRAND CROSSING 17 WEST ENGLEWOOD 17 WEST ENGLEWOOD 17 AUBURN GRESHAM 17 GREATER GRAND CROSSING 17 WEST ENGLEWOOD | Verified Unverified | 10/11/2017 |
| 20-19-327-018-0000 20-20-306-011-0000 20-28-319-006-0000 20-28-320-013-0000 20-28-321-008-0000 20-28-321-008-0000 20-32-105-004-0000 20-33-101-012-0000 20-28-312-009-0000 20-33-112-018-0000 20-29-139-0000 20-29-139-0000 20-20-315-000000 20-20-315-0000000 20-20-315-000000 20-29-310-0000 20-29-310-0000 20-29-310-0000 20-29-310-0000 20-29-318-010-0000 20-29-318-010-0000 20-29-318-010-0000 20-29-318-010-0000 20-29-416-0006-0000 20-29-416-006-00000 20-29-416-006-00000 20-29-416-006-00000 | 2015 W 69TH ST 6723 S THROOP ST 7725 S NORMAL AVE 412 W WINNECONNA PKWY 7821 S HALSTED ST 1319 W 79TH ST 7925 S EMERALD AVE 7641 S NORMAL AVE 8039 S PARNELL AVE 1272 W 74TH ST 6814 S ELIZABETH ST 6821 S ELIZABETH ST 1641 W 69TH ST 1641 W 69TH ST 1641 W 69TH ST 1641 W 79TH ST 1838 W 79TH ST 1719 S HELDING AVE 7449 S ASHLAND AVE 7449 S ASHLAND AVE 7713 S RACINE AVE 7713 S RACINE AVE | Owned by City | RS-3 RT-4 B1-3 B1-2 RS-3 RT-4 B3-1 RS-3 RS-2 RS-3 RS-3 RS-3 RS-3 RS-3 RS-3 RS-3 RS-3 | 17 WEST ENGLEWOOD 17 GREATER GRAND CROSSING 17 GREATER GRAND CROSSING 17 GREATER GRAND CROSSING 17 AUBURN GRESHAM 17 AUBURN GRESHAM 17 GREATER GRAND CROSSING 17 WEST ENGLEWOOD 17 CHATHAM 17 WEST ENGLEWOOD 17 GRESHAM 17 AUBURN GRESHAM 17 AUBURN GRESHAM 17 GREATER GRAND CROSSING 17 WEST ENGLEWOOD 17 AUBURN GRESHAM 17 GREATER GRAND CROSSING 17 WEST ENGLEWOOD 17 AUBURN GRESHAM 17 AUBURN GRESHAM | Verified Unverified | 10/11/2017 |
| 20-19-327-018-0000 20-20-306-011-0000 20-28-319-006-0000 20-28-320-013-0000 20-28-321-008-0000 20-32-105-004-0000 20-33-101-012-0000 20-33-101-012-0000 20-33-112-018-0000 20-29-115-009-0000 20-29-129-031-0000 20-20-315-010-0000 20-20-315-010-0000 20-20-315-020-0000 20-20-305-020-0000 20-29-430-028-0000 20-29-430-028-0000 20-29-430-0328-0000 20-29-418-010-0000 20-29-418-010-0000 20-29-418-010-0000 20-29-418-010-0000 20-29-418-010-0000 20-29-418-010-0000 20-29-418-010-0000 20-29-418-010-0000 20-29-418-010-0000 20-29-418-010-0000 20-29-418-010-0000 20-29-418-010-0000 20-29-418-010-0000 20-29-418-010-0000 20-29-418-010-0000 20-29-418-010-0000 20-29-418-010-0000 | 2015 W 69TH ST 6723 S THROOP ST 7725 S NORMAL AVE 412 W WINNECONNA PKWY 7821 S HALSTED ST 1319 W 79TH ST 7925 S EMERALD AVE 7641 S NORMAL AVE 2757 S ASHLAND AVE 8039 S PARNELL AVE 1272 W 74TH ST 6827 S ELIZABETH ST 6827 S ELIZABETH ST 1244 W 69TH ST 1641 W 69TH ST 1641 W 69TH ST 6741 S ADA ST 852 W 79TH ST 934 W 79TH ST 934 W 79TH ST 934 W 79TH ST 7719 S FIELDING AVE 7713 S RACINE AVE 7713 S RACINE AVE 7713 S RACINE AVE 7713 S PACINE AST 7809 S HALSTED ST | Owned by City | RS-3 RT-4 B1-3 B1-2 RS-3 RT-4 B3-1 RS-3 RS-3 RS-3 RS-3 RS-3 B1-2 B1-2 B1-2 RT-4 RS-3 RS-3 RS-3 RS-3 RS-3 RS-3 RS-3 RS-3 | 17 WEST ENGLEWOOD 17 GREATER GRAND CROSSING 17 GREATER GRAND CROSSING 17 AUBURN GRESHAM 17 AUBURN GRESHAM 17 AUBURN GRESHAM 17 GREATER GRAND CROSSING 17 WEST ENGLEWOOD 17 CHATHAM 17 WEST ENGLEWOOD 17 AUBURN GRESHAM 17 AUBURN GRESHAM 17 GREATER GRAND CROSSING 17 WEST ENGLEWOOD 17 WEST ENGLEWOOD 17 AUBURN GRESHAM | Verified Unverified | 10/11/2017 |
| 20-19-327-018-0000 20-20-306-011-0000 20-28-319-006-0000 20-28-321-008-0000 20-28-321-008-0000 20-33-101-012-0000 20-33-101-012-0000 20-33-112-018-0000 20-33-112-018-0000 20-29-115-009-0000 20-29-115-00000 20-20-315-010-0000 20-20-315-010-0000 20-20-315-010-0000 20-20-315-010-0000 20-20-315-010-0000 20-29-430-0000 20-29-430-0000 20-29-430-0000 20-29-430-0000 20-29-430-0000 20-29-4318-010-0000 20-29-410-0000 20-29-410-00000 20-29-411-00000 20-29-411-00000 20-29-411-000000 20-28-311-0000000 20-28-311-0000000000000000000000000000000000 | 2015 W 69TH ST 6723 S THROOP ST 7725 S NORMAL AVE 412 W WINNECONNA PKWY 7821 S HALSTED ST 1319 W 79TH ST 7925 S EMERALD AVE 7641 S NORMAL AVE 8039 S PARNELL AVE 8039 S PARNELL AVE 1272 W 74TH ST 6814 S EUIZABETH ST 1214 W 69TH ST 1641 W 69TH ST 1641 W 69TH ST 6741 S ADA ST 852 W 79TH ST 838 W 79TH ST 934 S FIELDING AVE 7710 S PEORIA ST 7719 S FACINE AVE 7710 S PEORIA ST 7805 S HALSTED ST 7805 S HALSTED ST | Owned by City | RS-3 RT-4 B1-3 B1-2 RS-3 RT-4 B3-1 RS-3 RS-3 RS-3 RS-3 RS-3 B1-2 B1-2 RT-4 RS-3 B1-2 RT-4 B1-1 RS-3 B1-3 | 17 WEST ENGLEWOOD 17 GREATER GRAND CROSSING 17 GREATER GRAND CROSSING 17 GREATER GRAND CROSSING 17 AUBURN GRESHAM 17 AUBURN GRESHAM 17 AUBURN GRESHAM 18 GREATER GRAND CROSSING 17 WEST ENGLEWOOD 17 CHATHAM 17 WEST ENGLEWOOD 17 AUBURN GRESHAM 17 AUBURN GRESHAM 17 GREATER GRAND CROSSING 17 WEST ENGLEWOOD 17 WEST ENGLEWOOD 17 AUBURN GRESHAM | Verified Unverified | 10/11/2017 |
| 20-19-327-018-0000 20-20-306-011-0000 20-28-319-006-0000 20-28-321-008-0000 20-28-321-008-0000 20-28-321-008-0000 20-32-105-004-0000 20-33-101-012-0000 20-28-312-009-0000 20-33-112-018-0000 20-29-131-010-0000 20-29-131-010-0000 20-20-315-010-0000 20-20-315-00000 20-20-315-00000 20-29-340-0000 20-29-340-0000 20-29-340-0000 20-29-340-0000 20-29-318-010-0000 20-29-416-0000 20-29-416-0000 20-29-416-0000 20-29-416-0000 20-29-416-0000 20-29-416-0000 20-29-410-0000 20-29-431-0000 20-28-321-004-0000 20-28-321-004-0000 20-28-321-004-0000 20-28-321-004-0000 20-28-321-004-0000 20-28-321-004-0000 20-28-321-004-0000 20-28-321-004-0000 | 2015 W 69TH ST 6723 S THROOP ST 7725 S NORMAL AVE 412 W WINNECONNA PKWY 7821 S HALSTED ST 1319 W 79TH ST 7925 S EMERALD AVE 7641 S NORMAL AVE 7257 S ASHLAND AVE 8039 S PARNELL AVE 1272 W 74TH ST 6814 S ELIZABETH ST 6821 S ELIZABETH ST 1214 W 69TH ST 1641 W 69TH ST 1641 W 69TH ST 16741 S ADA ST 832 W 79TH ST 934 W 79TH ST 934 W 79TH ST 934 W 79TH ST 7719 S FIELDING AVE 7713 S RACINE AVE 7713 S RACINE AVE 7713 S RACINE AVE 7710 S PEORIA ST 7805 S HALSTED ST 7825 S HALSTED ST 7825 S HALSTED ST | Owned by City | RS-3 RT-4 B1-3 B1-2 RS-3 RT-4 B3-1 RS-3 RS-2 RS-3 RS-3 RS-3 RS-3 RS-3 RS-3 RS-3 RS-3 | 17 WEST ENGLEWOOD 17 GREATER GRAND CROSSING 17 GREATER GRAND CROSSING 17 GREATER GRAND CROSSING 17 AUBURN GRESHAM 17 AUBURN GRESHAM 17 GREATER GRAND CROSSING 17 WEST ENGLEWOOD 17 CHATHAM 17 WEST ENGLEWOOD 17 GRESTENGLEWOOD 17 WEST ENGLEWOOD 17 AUBURN GRESHAM 17 AUBURN GRESHAM 17 GREATER GRAND CROSSING 17 WEST ENGLEWOOD 17 AUBURN GRESHAM | Verified Unverified | 10/11/2017 |
| 20-19-327-018-0000 20-20-306-011-0000 20-28-319-006-0000 20-28-321-008-0000 20-28-321-008-0000 20-32-105-004-0000 20-33-101-012-0000 20-33-101-012-0000 20-33-112-018-0000 20-29-115-009-0000 20-29-129-031-0000 20-20-315-010-0000 20-20-315-010-0000 20-20-315-020-0000 20-20-305-020-0000 20-29-430-028-0000 20-29-430-028-0000 20-29-430-028-0000 20-29-416-006-0000 20-29-416-006-0000 20-29-416-006-0000 20-29-416-006-0000 20-29-311-0000 20-28-321-004-0000 20-28-321-004-0000 20-28-321-004-0000 20-28-321-004-0000 20-28-321-101-00000 20-28-321-101-00000 20-28-321-101-00000 20-28-321-101-00000 20-28-321-101-00000 20-28-321-101-00000 20-28-321-101-00000 | 2015 W 69TH ST 6723 S THROOP ST 7725 S NORMAL AVE 412 W WINNECONNA PKWY 7821 S HALSTED ST 1319 W 79TH ST 7925 S EMERALD AVE 7641 S NORMAL AVE 2757 S ASHLAND AVE 8039 S PARNELL AVE 1272 W 74TH ST 6827 S ELIZABETH ST 6827 S ELIZABETH ST 1241 W 69TH ST 12641 W 69TH ST 1641 W 69TH ST 1641 W 69TH ST 1719 S PIELDING AVE 7713 S ASHLAND AVE 7713 S ASHLAND AVE 7713 S FIELDING AVE 7713 S RACINE AVE 7713 S RACINE AVE 7713 S PAGINE AVE 7713 S PAGINE ST 7809 S HALSTED ST 7825 S HALSTED ST 7835 S HALSTED ST 7835 S HALSTED ST | Owned by City | RS-3 RT-4 B1-3 B1-2 RS-3 RT-4 B3-1 RS-3 RS-3 RS-3 RS-3 RS-3 B1-2 B1-2 B1-2 B1-1 RS-3 B1-3 B1-3 | 17 WEST ENGLEWOOD 17 GREATER GRAND CROSSING 17 GREATER GRAND CROSSING 17 AUBURN GRESHAM 17 AUBURN GRESHAM 17 AUBURN GRESHAM 17 GREATER GRAND CROSSING 17 WEST ENGLEWOOD 17 CHATHAM 17 WEST ENGLEWOOD 17 AUBURN GRESHAM | Verified Unverified | 10/11/2017 |
| 20-19-327-018-0000 20-20-306-011-0000 20-28-319-006-0000 20-28-321-008-0000 20-28-321-008-0000 20-33-101-012-0000 20-33-101-012-0000 20-33-112-018-0000 20-33-112-018-0000 20-33-112-018-0000 20-29-115-009-0000 20-20-315-010-0000 20-20-315-010-0000 20-20-315-010-0000 20-20-315-010-0000 20-20-315-010-0000 20-29-430-028-0000 20-29-430-0000 20-29-430-0000 20-29-431-00000 20-29-431-00000 20-29-431-00000 20-29-431-00000 20-29-431-00000 20-29-431-00000 20-29-431-00000 20-28-331-000000 20-28-331-0000000 20-28-331-0000000000000000000000000000000000 | 2015 W 69TH ST 6723 S THROOP ST 7725 S NORMAL AVE 412 W WINNECONNA PKWY 7821 S HALSTED ST 1319 W 79TH ST 7925 S EMERALD AVE 7641 S NORMAL AVE 8039 S PARNELL AVE 1272 W 74TH ST 6814 S ELIZABETH ST 6814 S ELIZABETH ST 1214 W 69TH ST 6741 S ADA ST 852 W 79TH ST 838 W 79TH ST 934 W 79TH ST 934 W 79TH ST 934 W 79TH ST 7719 S FIELDING AVE 7710 S PEORIA ST 7809 S HALSTED ST 7825 S HALSTED ST 7835 S HALSTED ST 7835 S HALSTED ST 7845 S HALSTED ST | Owned by City | RS-3 RT-4 B1-3 B1-2 RS-3 RT-4 B3-1 RS-3 RS-3 RS-3 RS-3 RS-3 RS-3 B1-2 B1-2 RT-4 M2-2 B1-1 RS-3 B1-3 B1-3 B1-3 B1-3 B1-3 B1-3 | 17 WEST ENGLEWOOD 17 GREATER GRAND CROSSING 17 GREATER GRAND CROSSING 17 GREATER GRAND CROSSING 17 AUBURN GRESHAM 17 AUBURN GRESHAM 17 AUBURN GRESHAM 18 GREATER GRAND CROSSING 17 WEST ENGLEWOOD 17 CHATHAM 19 WEST ENGLEWOOD 17 AUBURN GRESHAM | Verified Unverified | 10/11/2017 |
| 20-19-327-018-0000 20-20-306-011-0000 20-28-319-006-0000 20-28-321-008-0000 20-28-321-008-0000 20-28-321-008-0000 20-32-105-004-0000 20-33-101-012-0000 20-28-312-009-0000 20-33-112-018-0000 20-29-131-0000 20-29-131-0000 20-20-315-00000 20-20-315-00000 20-20-315-00000 20-29-430-0000 20-29-430-0000 20-29-430-0000 20-29-430-0000 20-29-430-0000 20-29-430-0000 20-29-430-0000 20-28-311-0000 20-28-311-00000 20-28-311-00000 20-28-311-00000 20-28-311-010000 20-28-311-010000 20-28-311-010000 20-28-311-010000 20-28-311-010000 20-28-311-010000 20-28-311-010000 20-28-311-010000 20-28-311-010000 20-28-311-010000 20-28-311-010000 20-28-311-010000 | 2015 W 69TH ST 6723 S THROOP ST 7725 S NORMAL AVE 412 W WINNECONNA PKWY 7821 S HALSTED ST 1319 W 79TH ST 7925 S EMERALD AVE 7641 S NORMAL AVE 2757 S ASHLAND AVE 8039 S PARNELL AVE 1272 W 74TH ST 6824 S ELIZABETH ST 6824 S ELIZABETH ST 16214 W 69TH ST 1641 W 69TH ST 1641 W 69TH ST 1641 W 79TH ST 1838 W 79TH ST 1934 W 79TH ST 1934 W 79TH ST 1935 S RACINE AVE 1713 S RACINE AVE 1713 S RACINE AVE 1713 S PACINE AVE 1783 S HALSTED ST 17835 S HALSTED ST 17845 S HALSTED ST 1784 S S HALSTED ST 1785 W 79TH ST 1786 S S HALSTED ST 1786 S S HALSTED ST 1786 S S HALSTED ST 1787 W 79TH ST 1797 W 79TH ST 1797 W 79TH ST 1797 S PERSON ST 1797 W 79TH ST 1797 S PERSON ST 1797 W 79TH ST 1797 S PERSON ST 1797 S PERSON ST 1797 W 79TH ST 1797 S PERSON ST 1797 S PERSON ST 1797 S PERSON ST 1797 W 79TH ST 1797 S PERSON ST 1797 S PERSON ST 1797 S PERSON ST 1797 S PERSON ST 1797 W 79TH ST 1797 S PERSON ST 17 | Owned by City | RS-3 RT-4 B1-3 B1-2 RS-3 RT-4 B3-1 RS-3 RS-2 RS-3 RS-3 RS-3 RS-3 RS-3 RS-3 B1-2 B1-2 B1-2 B1-1 RS-3 B1-3 B1-3 B1-3 B1-3 B1-3 B1-3 B1-3 B1 | 17 WEST ENGLEWOOD 17 GREATER GRAND CROSSING 17 GREATER GRAND CROSSING 17 GREATER GRAND CROSSING 17 AUBURN GRESHAM 17 AUBURN GRESHAM 17 GREATER GRAND CROSSING 17 WEST ENGLEWOOD 17 AUBURN GRESHAM | Verified Unverified | 10/11/2017 |
| 20-19-327-018-0000 20-20-306-011-0000 20-28-319-006-0000 20-28-320-013-0000 20-28-321-008-0000 20-32-105-004-0000 20-33-101-012-0000 20-33-101-012-0000 20-33-112-018-0000 20-29-115-009-0000 20-29-129-031-0000 20-20-315-010-0000 20-20-315-010-0000 20-20-315-020-0000 20-29-340-028-0000 20-29-430-032-0000 20-29-430-032-0000 20-29-430-032-0000 20-29-438-030-0000 20-29-416-006-0000 20-28-318-010-0000 20-28-311-009-0000 20-28-311-009-0000 20-28-311-009-0000 20-28-311-009-0000 20-28-311-009-0000 20-28-311-009-0000 20-28-311-009-0000 20-28-311-009-0000 20-28-311-009-0000 20-28-311-009-0000 20-28-311-009-0000 20-28-311-009-0000 20-28-311-009-0000 20-29-318-010-0000 20-28-311-009-0000 20-28-311-009-0000 20-29-318-010-0000 20-28-311-009-0000 20-29-318-010-0000 20-29-318-010-0000 20-29-318-010-0000 | 2015 W 69TH ST 6723 S THROOP ST 7725 S NORMAL AVE 412 W WINNECONNA PKWY 7821 S HALSTED ST 1319 W 79TH ST 7925 S EMERALD AVE 7641 S NORMAL AVE 2725 Y ASHLAND AVE 8039 S PARNELL AVE 1272 W 74TH ST 6827 S EULZABETH ST 6827 S EULZABETH ST 1641 W 69TH ST 1641 W 69TH ST 1641 W 69TH ST 1641 W 69TH ST 1719 S FIELDING AVE 7719 S FIELDING ST 7710 S PEORIA ST 7809 S HALSTED ST 7825 S HALSTED ST 7825 S HALSTED ST 7835 S HALSTED ST 7836 S S HALSTED ST 7837 S ABERDEEN ST 7619 S EGGLESTON AVE | Owned by City | RS-3 RT-4 B1-3 B1-2 RS-3 RT-4 B3-3 RS-2 RS-3 RS-3 RS-3 RS-3 B1-2 B1-2 RS-3 RS-3 B1-2 B1-2 RT-4 RS-3 B1-3 B1-3 B1-3 B1-3 B1-3 B1-3 B1-3 B1 | 17 WEST ENGLEWOOD 17 GREATER GRAND CROSSING 17 GREATER GRAND CROSSING 17 AUBURN GRESHAM 17 AUBURN GRESHAM 17 AUBURN GRESHAM 17 GREATER GRAND CROSSING 17 WEST ENGLEWOOD 17 CHATHAM 17 WEST ENGLEWOOD 17 AUBURN GRESHAM 17 ENGLEWOOD 17 GREATER GRAND CROSSING | Verified Unverified | 10/11/2017 |
| 20-19-327-018-0000 20-20-306-011-0000 20-28-319-006-0000 20-28-321-008-0000 20-28-321-008-0000 20-33-101-012-0000 20-33-101-012-0000 20-33-112-018-0000 20-33-112-018-0000 20-33-112-018-0000 20-29-115-009-0000 20-20-315-010-0000 20-20-315-010-0000 20-20-315-010-0000 20-20-315-010-0000 20-20-315-010-0000 20-29-430-0000 20-29-430-0000 20-29-430-0000 20-29-430-0000 20-29-431-00000 20-29-431-00000 20-29-431-00000 20-29-431-00000 20-29-431-00000 20-29-431-00000 20-29-431-00000 20-29-431-00000 20-28-321-011-00000 20-28-321-011-00000 20-28-321-011-00000 20-28-331-0000000 20-28-331-0000000000000000000000000000000000 | 2015 W 69TH ST 6723 S THROOP ST 7725 S NORMAL AVE 412 W WINNECONNA PKWY 7821 S HALSTED ST 1319 W 79TH ST 7925 S EMERALD AVE 7641 S NORMAL AVE 8039 S PARNELL AVE 1272 W 74TH ST 6814 S ELIZABETH ST 6814 S ELIZABETH ST 1214 W 69TH ST 1641 W 69TH ST 16741 S ADA ST 852 W 79TH ST 838 W 79TH ST 934 W 79TH ST 934 W 79TH ST 7719 S FIELDING AVE 7710 S PEORIA ST 7809 S HALSTED ST 7805 S HALSTED ST 7825 S HALSTED ST 7835 S HALSTED ST 7837 S ABERDEEN ST 7619 S EGGLESTON AVE 7710 S FIELDING AVE | Owned by City | RS-3 RT-4 B1-3 B1-2 RS-3 RT-4 B3-1 RS-3 RS-3 RS-3 RS-3 RS-3 B1-2 B1-2 RT-4 M2-2 B1-1 RS-3 B1-3 B1-3 B1-3 B1-3 B1-3 B1-3 RS-3 RS-3 RS-3 RT-4 RS-3 RS-3 RS-3 RS-3 RS-3 RS-3 RS-3 RS-3 | 17 WEST ENGLEWOOD 17 GREATER GRAND CROSSING 17 GREATER GRAND CROSSING 17 GREATER GRAND CROSSING 17 AUBURN GRESHAM 17 AUBURN GRESHAM 17 GREATER GRAND CROSSING 17 WEST ENGLEWOOD 17 AUBURN GRESHAM | Verified Unverified | 10/11/2017 |
| 20-19-327-018-0000 20-20-306-011-0000 20-28-319-006-0000 20-28-320-013-0000 20-28-321-008-0000 20-28-321-008-0000 20-38-105-004-0000 20-38-101-012-0000 20-28-312-009-0000 20-29-115-009-0000 20-29-115-009-0000 20-29-130-0000 20-20-315-010-0000 20-20-315-010-0000 20-20-315-010-0000 20-29-430-020-0000 20-29-430-020-0000 20-29-430-020-0000 20-29-430-020-0000 20-29-430-0000 20-29-431-0000 20-28-318-010-0000 20-28-311-010-0000 20-28-311-010-0000 20-28-311-010-0000 20-28-311-010-0000 20-28-311-010-0000 20-28-311-010-0000 20-28-311-010-0000 20-28-311-010-0000 20-28-311-010-0000 20-28-311-010-0000 20-28-311-010-0000 20-28-311-010-0000 20-28-311-010-0000 20-28-311-010-0000 20-28-311-010-0000 20-28-311-010-0000 20-28-311-010-0000 20-28-311-010-0000 20-28-311-010-0000 20-28-311-010-0000 20-28-311-010-0000 20-28-311-010-0000 20-28-311-010-0000 20-28-311-010-0000 | 2015 W 69TH ST 6723 S THROOP ST 7725 S NORMAL AVE 412 W WINNECONNA PKWY 7821 S HALSTED ST 1319 W 79TH ST 7925 S EMERALD AVE 7641 S NORMAL AVE 2757 S ASHLAND AVE 8039 S PARNELL AVE 1272 W 74TH ST 6824 S ELIZABETH ST 6824 S ELIZABETH ST 1641 W 69TH ST 1641 W 69TH ST 1641 W 69TH ST 16741 S ADA ST 852 W 79TH ST 334 W 79TH ST 7719 S PIELDING AVE 7449 S ASHLAND AVE 7713 S RACINE AVE 7713 S RACINE AVE 7713 S PASTED ST 7805 S HALSTED ST 7825 S HALSTED ST 7845 S HALSTED ST 7845 S HALSTED ST 7872 S GEIESTON AVE 7737 S FERDING ST 7737 S ABERDEEN ST 7619 S EGGIESTON AVE 7731 S FEGELING AVE | Owned by City | RS-3 RT-4 B1-3 B1-2 RS-3 RT-4 B3-3 RS-2 RS-3 RS-3 RS-3 RS-3 B1-2 B1-2 RS-3 RS-3 B1-2 B1-2 RT-4 RS-3 B1-3 B1-3 B1-3 B1-3 B1-3 B1-3 B1-3 B1 | 17 WEST ENGLEWOOD 17 GREATER GRAND CROSSING 17 GREATER GRAND CROSSING 17 AUBURN GRESHAM 17 AUBURN GRESHAM 17 AUBURN GRESHAM 17 GREATER GRAND CROSSING 17 WEST ENGLEWOOD 17 CHATHAM 17 WEST ENGLEWOOD 17 AUBURN GRESHAM 17 AUBURN GRESHAM 17 AUBURN GRESHAM 17 GREATER GRAND CROSSING 17 WEST ENGLEWOOD 18 GRESHAM 17 AUBURN GRESHAM 17 GREATER GRAND CROSSING 17 GREATER GRAND CROSSING 17 CHATHAM | Verified Unverified | 10/11/2017 |
| 20-19-327-018-0000 20-20-306-011-0000 20-28-319-006-0000 20-28-321-008-0000 20-28-321-008-0000 20-33-101-012-0000 20-33-101-012-0000 20-33-112-018-0000 20-33-112-018-0000 20-33-112-018-0000 20-29-115-009-0000 20-20-315-010-0000 20-20-315-010-0000 20-20-315-010-0000 20-20-315-010-0000 20-20-315-010-0000 20-29-430-0000 20-29-430-0000 20-29-430-0000 20-29-430-0000 20-29-431-00000 20-29-431-00000 20-29-431-00000 20-29-431-00000 20-29-431-00000 20-29-431-00000 20-29-431-00000 20-29-431-00000 20-28-321-011-00000 20-28-321-011-00000 20-28-321-011-00000 20-28-331-0000000 20-28-331-0000000000000000000000000000000000 | 2015 W 69TH ST 6723 S THROOP ST 7725 S NORMAL AVE 412 W WINNECONNA PKWY 7821 S HALSTED ST 1319 W 79TH ST 7925 S EMERALD AVE 7641 S NORMAL AVE 2725 Y ASHLAND AVE 8039 S PARNELL AVE 1272 W 74TH ST 6827 S ELIZABETH ST 6827 S ELIZABETH ST 1641 W 69TH ST 1641 W 69TH ST 1641 W 69TH ST 1641 W 69TH ST 1719 S FIELDING AVE 7713 S RACINE AVE 7713 S RACINE AVE 7713 S RACINE AVE 7713 S RACINE AVE 7713 S PASHLATED ST 7825 S HALSTED ST 7825 S HALSTED ST 7825 S HALSTED ST 7837 S ABERDEEN ST 7619 S EGGLESTON AVE 7701 S FIELDING AVE 7713 F SEGLESTON AVE 7715 S FEGLESTON AVE 7717 S T S REGLESTON AVE 7719 S FIELDING ST 7827 S ABERDEEN ST 7827 S ABERDEEN ST 7619 S EGGLESTON AVE 7701 S FIELDING AVE | Owned by City | RS-3 RT-4 B1-3 B1-2 RS-3 RT-4 B3-1 RS-3 RS-2 RS-3 RS-3 RS-3 RS-3 RS-3 RS-3 B1-2 B1-2 B1-1 RS-3 B1-3 B1-3 B1-3 B1-3 B1-3 B1-3 B1-3 B1 | 17 WEST ENGLEWOOD 17 GREATER GRAND CROSSING 17 GREATER GRAND CROSSING 17 GREATER GRAND CROSSING 17 AUBURN GRESHAM 17 AUBURN GRESHAM 17 AUBURN GRESHAM 18 GREATER GRAND CROSSING 17 WEST ENGLEWOOD 17 CHATHAM 19 WEST ENGLEWOOD 17 AUBURN GRESHAM 18 AUBURN GRESHAM 19 AUBURN GRESHAM 19 AUBURN GRESHAM 19 AUBURN GRESHAM 10 AUBURN GRESHAM 10 AUBURN GRESHAM 11 AUBURN GRESHAM 17 AUBURN GRESHAM 18 AUBURN GRESHAM 19 AUBURN GRESHAM 19 AUBURN GRESHAM 19 AUBURN GRESHAM 19 AUBURN GRESHAM 10 AUBURN GRESHAM 10 AUBURN GRESHAM 10 AUBURN GRESHAM 11 AU | Verified Unverified | 10/11/2017 |
| 20-19-327-018-0000 20-20-306-011-0000 20-28-319-006-0000 20-28-320-013-0000 20-28-321-008-0000 20-32-105-004-0000 20-33-101-012-0000 20-33-101-012-0000 20-33-112-018-0000 20-29-115-009-0000 20-29-129-031-0000 20-20-315-010-0000 20-20-315-010-0000 20-20-315-020-0000 20-29-310-0000 20-29-310-0000 20-29-310-0000 20-29-310-0000 20-29-410-0000 20-29-410-0000 20-29-410-0000 20-28-318-010-0000 20-28-318-010-0000 20-28-318-010-0000 20-28-318-010-0000 20-28-318-010-0000 20-28-318-010-0000 20-28-318-010-0000 20-28-318-010-0000 20-28-318-010-0000 20-28-318-010-0000 20-28-318-010-0000 20-28-318-010-0000 20-28-318-010-0000 20-28-318-010-0000 20-28-318-010-0000 20-28-318-010-0000 20-38-318-010-0000 20-38-318-010-0000 20-38-318-010-0000 20-38-318-010-0000 20-38-318-010-0000 20-38-318-010-0000 20-38-318-010-0000 20-38-318-010-0000 20-38-318-010-0000 20-38-318-010-0000 20-38-318-010-0000 20-38-318-010-0000 20-38-318-010-0000 20-38-318-010-0000 20-38-318-010-0000 | 2015 W 69TH ST 6723 S THROOP ST 7725 S NORMAL AVE 412 W WINNECONNA PKWY 7821 S HALSTED ST 1319 W 79TH ST 7925 S EMERALD AVE 7641 S NORMAL AVE 2757 S ASHLAND AVE 8039 S PARNELL AVE 1272 W 74TH ST 6824 S ELIZABETH ST 6824 S ELIZABETH ST 1641 W 69TH ST 1641 W 69TH ST 1641 W 69TH ST 16741 S ADA ST 852 W 79TH ST 334 W 79TH ST 7719 S PIELDING AVE 7449 S ASHLAND AVE 7713 S RACINE AVE 7713 S RACINE AVE 7713 S PASTED ST 7805 S HALSTED ST 7825 S HALSTED ST 7845 S HALSTED ST 7845 S HALSTED ST 7872 S GEIESTON AVE 7737 S FERDING ST 7737 S ABERDEEN ST 7619 S EGGIESTON AVE 7731 S FEGELING AVE | Owned by City | RS-3 RT-4 B1-3 B1-2 RS-3 RT-4 B3-1 RS-3 RS-2 RS-3 RS-3 RS-3 B1-2 B1-2 B1-2 RT-4 RS-3 B1-3 B1-3 B1-3 B1-3 B1-3 B1-3 B1-3 B1 | 17 WEST ENGLEWOOD 17 GREATER GRAND CROSSING 17 GREATER GRAND CROSSING 17 AUBURN GRESHAM 17 AUBURN GRESHAM 17 AUBURN GRESHAM 17 GREATER GRAND CROSSING 17 WEST ENGLEWOOD 17 AUBURN GRESHAM 18 AUBURN GRESHAM 19 AUBURN GRESHAM 19 AUBURN GRESHAM 17 AUBURN GRESHAM 17 AUBURN GRESHAM 18 AUBURN GRESHAM 19 AUBURN GRESHAM 10 AUBURN GRESHAM 10 AUBURN GRESHAM 10 AUBURN GRESHAM 11 AUB | Verified Unverified | 10/11/2017 |
| 20-19-327-018-0000 20-20-306-011-0000 20-28-319-006-0000 20-28-321-008-0000 20-28-321-008-0000 20-28-321-008-0000 20-28-312-009-0000 20-28-312-009-0000 20-28-312-009-0000 20-29-115-009-0000 20-29-115-009-0000 20-29-115-009-0000 20-29-115-009-0000 20-29-115-009-0000 20-29-115-009-0000 20-29-115-009-0000 20-29-115-009-0000 20-29-115-009-0000 20-29-115-009-0000 20-29-115-009-0000 20-29-115-009-0000 20-29-115-009-0000 20-29-115-009-0000 20-29-115-009-0000 20-29-115-009-0000 20-29-115-009-0000 20-29-115-009-0000 20-28-321-011-0000 20-28-311-000-0000 20-28-311-001-0000 20-28-311-001-0000 20-28-311-001-0000 20-28-311-001-0000 20-28-311-001-0000 20-28-311-001-0000 20-28-311-001-0000 20-28-311-001-0000 20-28-311-001-0000 20-28-311-001-0000 20-28-311-001-0000 20-28-311-001-0000 20-28-311-001-0000 20-28-311-001-0000 20-28-311-001-0000 20-28-311-001-0000 20-28-311-001-0000 20-29-129-025-0000 20-19-315-001-0000 | 2015 W 69TH ST 6723 S THROOP ST 7725 S NORMAL AVE 412 W WINNECONNA PKWY 7821 S HALSTED ST 1319 W 79TH ST 7925 S EMERALD AVE 7641 S NORMAL AVE 8039 S PARNELL AVE 8039 S PARNELL AVE 1272 W 74TH ST 6814 S ELIZABETH ST 6821 S ELIZABETH ST 1214 W 69TH ST 1641 W 69TH ST 1641 W 69TH ST 1641 W 69TH ST 1641 W 69TH ST 1719 S PELDING AVE 7719 S PEDRIA ST 7719 S PARNELL AVE 7710 S PEORIA ST 7809 S HALSTED ST 7809 S HALSTED ST 7805 S HALSTED ST 7815 S ABERDEEN ST 7619 S EGGLESTON AVE 7701 S PEGDING AVE 7711 S PEGDING AVE 7710 S PEGDING ST 7710 S PEDRIA ST 7 | Owned by City | RS-3 RT-4 B1-3 B1-2 RS-3 RT-4 B3-1 RS-3 RS-3 RS-3 RS-3 RS-3 B1-2 RT-4 M2-2 RT-4 M2-2 RT-4 M2-2 RT-4 RS-3 RS-3 RS-3 RS-3 RS-3 RS-3 RS-3 RS-3 | 17 WEST ENGLEWOOD 17 GREATER GRAND CROSSING 17 GREATER GRAND CROSSING 17 GREATER GRAND CROSSING 17 AUBURN GRESHAM 17 AUBURN GRESHAM 17 AUBURN GRESHAM 17 GREATER GRAND CROSSING 17 WEST ENGLEWOOD 17 AUBURN GRESHAM 18 AUBURN GRESHAM 19 AUBURN GRESHAM 17 AUBURN GRESHAM 17 AUBURN GRESHAM 18 AUBURN GRESHAM 19 AUBURN GRESHAM 19 AUBURN GRESHAM 10 AUBURN GRESHAM 11 AUBURN GRESHA | Verified Unverified | 10/11/2017 |
| 20-19-327-018-0000 20-20-306-011-0000 20-28-319-006-0000 20-28-321-008-0000 20-28-321-008-0000 20-28-321-008-0000 20-28-31-010-0000 20-28-31-010-0000 20-28-31-010-0000 20-29-115-009-0000 20-29-115-009-0000 20-29-115-009-0000 20-29-115-009-0000 20-29-115-009-0000 20-29-115-009-0000 20-29-115-009-0000 20-29-115-009-0000 20-29-110-0000 20-29-110-0000 20-29-110-0000 20-29-110-0000 20-29-110-0000 20-29-110-0000 20-29-110-0000 20-29-110-0000 20-29-110-0000 20-29-110-0000 20-29-110-0000 20-29-110-0000 20-29-110-0000 20-29-110-0000 20-29-110-0000 20-29-110-0000 20-29-110-0000 20-29-110-0000 20-29-110-0000 20-29-110-0000 20-29-110-0000 20-29-110-0000 20-29-110-0000 20-29-110-0000 20-29-110-0000 20-29-110-0000 20-29-110-0000 20-29-110-0000 20-29-110-0000 20-29-110-0000 20-19-110-323-009-0000 20-19-110-33-009-0000 20-19-110-33-009-0000 20-19-110-0000 | 2015 W 69TH ST 6723 S THROOP ST 7725 S NORMAL AVE 412 W WINNECONNA PKWY 7821 S HALSTED ST 1319 W 79TH ST 7925 S EMERALD AVE 7641 S NORMAL AVE 2757 S ASHLAND AVE 8039 S PARNELL AVE 1272 W 74TH ST 6827 S ELIZABETH ST 16827 S ELIZABETH ST 1641 W 69TH ST 1641 W 69TH ST 16741 S ADA ST 852 W 79TH ST 838 W 79TH ST 934 W 79TH ST 934 W 79TH ST 7719 S PIELDING AVE 7449 S ASHLAND AVE 7713 S RACINE AVE 7713 S RACINE AVE 7713 S PACINE ST 7885 S HALSTED ST 7885 S HALSTED ST 7885 S HALSTED ST 787 W 79TH ST 7737 S ABERDEEN ST 7619 S EGGLESTON AVE 7731 S FEGLING AVE 7931 S PARNELL AVE 1221 W 73RD PL 2039 W 70TH ST 2029 W 69TH ST | Owned by City | RS-3 RT-4 B1-3 B1-2 RS-3 RT-4 B3-1 RS-3 RS-3 RS-3 RS-3 B1-2 B1-2 RT-4 M2-2 B1-1 RS-3 B1-3 B1-3 B1-3 B1-3 RS-3 RS-3 RS-3 RS-3 RS-3 RS-3 RS-3 RS | 17 WEST ENGLEWOOD 17 GREATER GRAND CROSSING 17 GREATER GRAND CROSSING 17 GREATER GRAND CROSSING 17 AUBURN GRESHAM 17 AUBURN GRESHAM 17 AUBURN GRESHAM 18 GREATER GRAND CROSSING 17 WEST ENGLEWOOD 19 WEST ENGLEWOOD 17 WEST ENGLEWOOD 17 WEST ENGLEWOOD 17 WEST ENGLEWOOD 18 WEST ENGLEWOOD 19 WEST ENGLEWOOD 10 WEST ENGLEWOOD 17 WEST ENGLEWOOD 17 AUBURN GRESHAM 17 AUBURN GRESHAM 18 AUBURN GRESHAM 19 AUBURN GRESHAM 19 AUBURN GRESHAM 17 AUBURN GRESHAM 17 AUBURN GRESHAM 18 AUBURN GRESHAM 19 AUBURN GRESHAM 17 AUBURN GRESHAM 17 AUBURN GRESHAM 18 AUBURN GRESHAM 19 AUBURN GRESHAM 17 AUBURN GRESHAM 17 AUBURN GRESHAM 18 AUBURN GRESHAM 19 AUBURN GRESHAM 19 AUBURN GRESHAM 17 AUBURN GRESHAM 18 AUBURN GRESHAM 19 AUBURN GRESHAM 19 AUBURN GRESHAM 17 AUBURN GRESHAM 17 AUBURN GRESHAM 18 AUBURN GRESHAM 19 AUBURN GRESHAM 19 AUBURN GRESHAM 17 AUBURN GRESHAM 17 AUBURN GRESHAM 18 AUBURN GRESHAM 19 AUBURN GRESHAM 19 AUBURN GRESHAM 17 AUBURN GRESHAM 18 AUBURN GRESHAM 19 AUBURN GRESHAM 10 AUBURN GRESHA | Verified Unverified | 10/11/2017 |
| 20-19-327-018-0000 20-20-306-011-0000 20-28-319-006-0000 20-28-321-008-0000 20-28-321-008-0000 20-28-321-008-0000 20-28-312-009-0000 20-28-312-009-0000 20-28-312-009-0000 20-29-115-009-0000 20-29-115-009-0000 20-29-130-0000 20-20-315-010-0000 20-20-315-010-0000 20-20-315-020-0000 20-29-340-020-0000 20-29-340-020-0000 20-29-340-020-0000 20-29-318-010-0000 20-28-318-010-0000 20-28-318-010-0000 20-28-318-010-0000 20-28-318-010-0000 20-28-318-010-0000 20-28-318-010-0000 20-28-318-010-0000 20-28-318-010-0000 20-28-318-010-0000 20-28-318-010-0000 20-28-318-010-0000 20-28-318-010-0000 20-28-318-010-0000 20-28-318-010-0000 20-28-318-010-0000 20-28-318-010-0000 20-28-318-010-0000 20-28-318-010-0000 20-28-318-010-0000 20-28-318-001-0000 20-28-336-009-0000 20-19-336-009-0000 20-19-412-020-0000 20-19-413-038-0000 20-19-413-038-0000 | 2015 W 69TH ST 6723 S THROOP ST 7725 S NORMAL AVE 412 W WINNECONNA PKWY 7821 S HALSTED ST 1319 W 79TH ST 7925 S EMERALD AVE 7641 S NORMAL AVE 2757 S ASHLAND AVE 8039 S PARNELL AVE 1272 W 74TH ST 6827 S ELIZABETH ST 1214 W 69TH ST 1214 W 69TH ST 1641 W 69TH ST 1641 W 69TH ST 1641 W 69TH ST 1719 S PIELDING AVE 7449 S ASHLAND AVE 7449 S ASHLAND AVE 7713 S RACINE AVE 7713 S RACINE AVE 7713 S PARSELL ST 7825 S HALSTED ST 7825 S HALSTED ST 7827 S ABERDEEN ST 7619 S EGGLESTON AVE 7701 S PEGNIA ST 7827 S ABERDEEN ST 7619 S EGGLESTON AVE 7701 S PEGNIA ST 7827 S ABERDEEN ST 7619 S EGGLESTON AVE 7701 S PEGNIA ST 7827 S ABERDEEN ST 7619 S EGGLESTON AVE 7701 S PEGNIA ST 7827 S ABERDEEN ST 7619 S EGGLESTON AVE 7701 S PEGNIA ST 7827 S ABERDEEN ST 7619 S EGGLESTON AVE 7701 S PERMELL AVE 1221 W 73RD PL 2039 W 70TH ST 2029 W 69TH ST 6802 S HERMITAGE AVE 1716 W 69TH ST 1653 W 69TH ST | Owned by City | RS-3 RT-4 B1-3 B1-2 RS-3 RT-4 B3-1 RS-3 RS-2 RS-3 RS-3 RS-3 RS-3 B1-2 B1-2 B1-1 RS-3 B1-3 B1-3 B1-3 B1-3 B1-3 B1-3 B1-3 RT-4 RT-4 RT-4 RT-4 RT-4 RS-3 RS-3 RS-3 RS-3 RS-3 RS-3 RS-3 RS-3 | 17 WEST ENGLEWOOD 17 GREATER GRAND CROSSING 17 GREATER GRAND CROSSING 17 AUBURN GRESHAM 17 AUBURN GRESHAM 17 AUBURN GRESHAM 17 AUBURN GRESHAM 17 GREATER GRAND CROSSING 17 WEST ENGLEWOOD 17 CHATHAM 17 WEST ENGLEWOOD 17 AUBURN GRESHAM 18 AUBURN GRESHAM 19 AUBURN GRESHAM 19 AUBURN GRESHAM 17 AUBURN GRESHAM 17 AUBURN GRESHAM 18 AUBURN GRESHAM 19 AUBURN GRESHAM 19 AUBURN GRESHAM 19 AUBURN GRESHAM 19 AUBURN GRESHAM 10 AUBURN GRESHAM 11 AUBURN GRE | Verified Unverified | 10/11/2017 |
| 20-19-327-018-0000 20-20-306-011-0000 20-28-319-006-0000 20-28-320-013-0000 20-28-321-008-0000 20-32-105-004-0000 20-33-101-012-0000 20-33-101-012-0000 20-33-112-018-0000 20-29-115-009-0000 20-29-129-031-0000 20-20-315-010-0000 20-20-315-010-0000 20-20-315-020-0000 20-29-310-0000 20-29-310-0000 20-29-310-0000 20-29-310-0000 20-29-310-0000 20-29-310-0000 20-29-310-0000 20-29-310-0000 20-28-318-010-0000 20-28-318-010-0000 20-28-318-010-0000 20-28-318-010-0000 20-28-318-010-0000 20-28-318-010-0000 20-28-318-010-0000 20-28-318-010-0000 20-28-318-010-0000 20-28-318-010-0000 20-28-318-010-0000 20-28-318-010-0000 20-28-318-010-0000 20-28-318-010-0000 20-29-19-025-0000 20-19-313-00000 20-29-18-012-0000 20-29-18-012-0000 20-29-19-025-0000 20-19-336-009-0000 20-19-331-009-0000 20-19-413-038-0000 20-19-412-020-0000 20-19-412-020-0000 20-19-412-00000 20-19-412-00000 20-19-412-00000 20-19-412-00000 | 2015 W 69TH ST 6723 S THROOP ST 7725 S NORMAL AVE 412 W WINNECONNA PKWY 7821 S HALSTED ST 1319 W 79TH ST 7925 S EMERALD AVE 7641 S NORMAL AVE 8039 S PARNELL AVE 1272 W 74TH ST 6827 S ELIZABETH ST 6827 S ELIZABETH ST 1641 W 69TH ST 1719 S FIELDING AVE 7713 S RACINE AVE 7719 S FIELDING AVE 7713 S RACINE AVE 7710 S PEORIA ST 7809 S HALSTED ST 7825 S HALSTED ST 7825 S HALSTED ST 7835 S HALSTED ST 7837 S ABERDEEN ST 757 W 79TH ST 7327 S ABERDEEN ST 7619 S EGGLESTON AVE 7701 S PERLING AVE 7701 S FIELDING AVE 7701 S FIELDING AVE 7701 S TIELDING AVE 7701 S FIELDING AVE 1722 W 79TH ST 1732 S ABERDEEN ST 1693 S GEGLESTON AVE 1701 S FIELDING AVE 170 | Owned by City | RS-3 RT-4 B1-3 B1-2 RS-3 RT-4 B3-1 RS-3 RS-2 RS-3 RS-3 RS-3 B1-2 B1-2 B1-2 RT-4 RS-3 B1-3 B1-3 B1-3 B1-3 B1-3 B1-3 B1-3 B1 | 17 WEST ENGLEWOOD 17 GREATER GRAND CROSSING 17 GREATER GRAND CROSSING 17 AUBURN GRESHAM 17 AUBURN GRESHAM 17 AUBURN GRESHAM 17 GREATER GRAND CROSSING 17 WEST ENGLEWOOD 17 AUBURN GRESHAM 18 AUBURN GRESHAM 18 AUBURN GRESHAM 18 AUBURN GRESHAM 19 AUBURN GRESHAM 19 AUBURN GRESHAM 19 AUBURN GRESHAM 10 AUB | Verified Unverified | 10/11/2017 |
| 20-19-327-018-0000 20-20-306-011-0000 20-28-319-006-0000 20-28-321-008-0000 20-28-321-008-0000 20-28-321-008-0000 20-38-101-010000 20-38-101-012-0000 20-28-312-009-0000 20-39-112-018-0000 20-29-131-018-0000 20-20-315-010-0000 20-20-315-010-0000 20-20-315-00000 20-29-310-0000 20-29-310-0000 20-29-310-0000 20-29-310-0000 20-29-310-0000 20-29-310-0000 20-29-310-0000 20-29-310-0000 20-29-310-0000 20-29-310-0000 20-29-310-0000 20-29-310-0000 20-29-310-0000 20-29-310-0000 20-29-310-0000 20-29-310-0000 20-29-310-0000 20-29-310-0000 20-29-310-0000 20-33-310-0000 20-33-310-00000 20-33-310-0000 20-33-310-0000 20-33-310-00000 20-33-310-000000 20-39-310-010-0000 20-39-310-010-0000 20-39-310-010-0000 20-39-310-010-0000 20-39-310-010-0000 20-39-310-010-0000 20-39-310-010-0000 20-39-310-010-0000 20-39-310-010-0000 20-39-310-010-0000 20-39-310-010-0000 20-39-310-010-0000 20-39-310-010-0000 20-39-310-010-0000 20-39-310-010-0000 20-39-310-010-0000 20-39-310-00000 20-39-310-0000 20-39-310-0000 20-39-310-0000 20-39-310-0000 20-39-310-0000 20-39-310-0000 20-39-310-0000 20-39-310-0000 20-39-310-0000 20-39-310-0000 20-39-310-0000 20-39-310-0000 20-39-310-0000 20-39-310-0000 20-39-310-0000 20-39-310-0000 | 2015 W 69TH ST 6723 S THROOP ST 7725 S NORMAL AVE 412 W WINNECONNA PKWY 7821 S HALSTED ST 1319 W 79TH ST 7925 S EMERALD AVE 7641 S NORMAL AVE 7641 S NORMAL AVE 7257 S ASHLAND AVE 8039 S PARNELL AVE 1272 W 74TH ST 6814 S ELIZABETH ST 68214 S ELIZABETH ST 16214 W 69TH ST 1641 W 69TH ST 1641 W 69TH ST 1641 W 79TH ST 934 W 79TH ST 934 W 79TH ST 934 W 79TH ST 934 W 79TH ST 7719 S FIELDING AVE 7713 S RACINE AVE 7713 S RACINE AVE 7713 S FALSTED ST 7809 S HALSTED ST 7809 S HALSTED ST 7809 S HALSTED ST 7815 S HALSTED ST 7825 S HALSTED ST 7835 S HALSTED ST 7815 S GGLESTON AVE 7931 S PARNELL AVE 1221 W 73RD PL 1221 W 73RD PL 1222 W 69TH ST 1632 W 69TH ST 1633 W 69TH ST 1643 W 69TH ST 1643 W 69TH ST 1643 W 69TH ST 1643 W 69TH ST 1714 S RACINE AVE | Owned by City | RS-3 RT-4 B1-3 B1-2 RS-3 RT-4 B3-1 RS-3 RS-3 RS-3 RS-3 B1-2 B1-2 RT-4 M2-2 B1-1 RS-3 B1-3 B1-3 B1-3 B1-3 RS-3 RS-3 RS-3 RS-3 RS-3 RS-3 RS-3 RS | 17 WEST ENGLEWOOD 17 GREATER GRAND CROSSING 17 GREATER GRAND CROSSING 17 GREATER GRAND CROSSING 17 AUBURN GRESHAM 17 AUBURN GRESHAM 17 AUBURN GRESHAM 18 GREATER GRAND CROSSING 17 WEST ENGLEWOOD 19 WEST ENGLEWOOD 17 WEST ENGLEWOOD 17 WEST ENGLEWOOD 17 WEST ENGLEWOOD 18 WEST ENGLEWOOD 19 WEST ENGLEWOOD 19 WEST ENGLEWOOD 10 WEST ENGLEWOOD 17 AUBURN GRESHAM 17 AUBURN GRESHAM 18 AUBURN GRESHAM 19 AUBURN GRESHAM 19 AUBURN GRESHAM 17 AUBURN GRESHAM 18 AUBURN GRESHAM 19 AUBURN GRESHAM 19 AUBURN GRESHAM 17 AUBURN GRESHAM 18 AUBURN GRESHAM 19 AUBURN GRESHAM 19 AUBURN GRESHAM 17 AUBURN GRESHAM 17 AUBURN GRESHAM 18 AUBURN GRESHAM 19 AUBURN GRESHAM 19 AUBURN GRESHAM 17 AUBURN GRESHAM 18 AUBURN GRESHAM 19 AUBURN GRESHAM 19 AUBURN GRESHAM 17 AUBURN GRESHAM 18 AUBURN GRESHAM 19 AUBURN GRESHAM 19 AUBURN GRESHAM 17 AUBURN GRESHAM 18 AUBURN GRESHAM 19 AUBURN GRESHAM | Verified Unverified | 10/11/2017 |
| 20-19-327-018-0000 20-20-306-011-0000 20-28-319-006-0000 20-28-321-008-0000 20-28-321-008-0000 20-28-321-008-0000 20-31-105-004-0000 20-33-101-012-0000 20-33-101-012-0000 20-33-112-018-0000 20-29-115-009-0000 20-29-130-0000 20-29-130-0000 20-29-315-010-0000 20-29-315-020-0000 20-29-310-0000 20-29-310-0000 20-29-310-0000 20-29-310-0000 20-29-310-0000 20-29-310-0000 20-29-310-0000 20-29-310-0000 20-29-310-0000 20-29-310-0000 20-29-310-0000 20-29-310-0000 20-29-310-0000 20-29-310-0000 20-28-311-0000 20-28-311-0000 20-28-311-0000 20-28-311-0000 20-28-311-0000 20-29-310-0000 20-315-0000 20-315-00000 20-315-00000 20-315-00000 20-315-00000 20-315-00000 20-315-00000 20-315-00000 20-315-00000 20-315-00000 20-315-00000 20-315-00000 20-315-00000 20-315-00000 20-315-00000 20-315-00000 20-315-00000 20-315-00000 20-315-00000 20-315-00000 20-315-00000 20-315-00000 20-315-00000 20-315-00000 20-315-00000 20-315-00000 20-315-00000 20-315-00000 20-315-00000 20-315-000000 20-315-000000 20-315-00000 | 2015 W 69TH ST 6723 S THROOP ST 7725 S NORMAL AVE 412 W WINNECONNA PKWY 7821 S HALSTED ST 1319 W 79TH ST 7925 S EMERALD AVE 7641 S NORMAL AVE 2757 S ASHLAND AVE 8039 S PARNELL AVE 1272 W 74TH ST 6827 S ELIZABETH ST 1214 W 69TH ST 1214 W 69TH ST 1641 W 69TH ST 1641 W 69TH ST 1719 S PIELDING AVE 7713 S RACINE AVE 7713 S RACINE AVE 7713 S RACINE AVE 7713 S FARSED ST 7809 S HALSTED ST 7809 S HALSTED ST 7825 S HALSTED ST 7827 S ARRELL ST 787 S FIELDING AVE 7713 F FIELDING AVE 7713 S PEGRIA ST 7809 S HALSTED ST 7809 S HALSTED ST 7809 S HALSTED ST 7810 S PEGRIA ST 7810 S PEGRIA ST 7827 S ARREDEN ST 7619 S EGGLESTON AVE 7701 S FERDING AVE 7701 S PEGRIA ST 7619 S EGGLESTON AVE 7701 S PEGRIA ST 7619 S EGGLESTON AVE 7701 S PERMELL AVE 1221 W 73RD PL 2039 W 70TH ST 1632 S HERMITAGE AVE 1716 W 69TH ST 1633 W 69TH ST 1633 W 69TH ST 1633 W 69TH ST 1653 W 69TH ST 1653 W 69TH ST | Owned by City | RS-3 RT-4 B1-3 B1-2 RS-3 RT-4 B3-1 RS-3 RS-2 RS-3 RS-3 RS-3 RS-3 B1-2 B1-2 B1-1 RS-3 B1-3 B1-3 B1-3 B1-3 B1-3 B1-3 B1-3 B1 | 17 WEST ENGLEWOOD 17 GREATER GRAND CROSSING 17 GREATER GRAND CROSSING 17 AUBURN GRESHAM 17 AUBURN GRESHAM 17 AUBURN GRESHAM 17 AUBURN GRESHAM 17 GREATER GRAND CROSSING 17 WEST ENGLEWOOD 17 CHATHAM 17 WEST ENGLEWOOD 17 AUBURN GRESHAM 17 ENGLEWOOD 17 GREATER GRAND CROSSING 17 GREATER GRAND CROSSING 17 GREATER GRAND CROSSING 17 GREATER GRAND CROSSING 17 CHATHAM 17 WEST ENGLEWOOD | Verified Unverified | 10/11/2017 |
| 20-19-327-018-0000 20-20-306-011-0000 20-28-319-006-0000 20-28-320-013-0000 20-28-321-008-0000 20-32-105-004-0000 20-33-101-012-0000 20-33-101-012-0000 20-33-112-018-0000 20-29-115-009-0000 20-29-115-009-0000 20-20-315-010-0000 20-20-315-010-0000 20-20-315-020-0000 20-29-310-0000 20-29-310-0000 20-29-310-0000 20-29-310-0000 20-29-310-0000 20-29-310-0000 20-29-310-0000 20-29-310-0000 20-29-310-0000 20-29-310-0000 20-29-310-0000 20-29-310-0000 20-29-310-0000 20-29-310-0000 20-29-310-0000 20-29-310-0000 20-29-310-0000 20-29-310-0000 20-39-310-0000 20-39-310-0000 20-39-310-0000 20-39-310-0000 20-39-310-0000 20-39-310-0000 20-39-310-0000 20-39-310-0000 20-39-310-0000 20-39-310-0000 20-39-310-0000 20-39-310-0000 20-39-310-0000 20-39-310-0000 20-39-310-0000 20-39-310-0000 20-39-310-0000 20-39-310-0000 20-39-310-0000 20-39-310-0000 20-39-310-0000 20-39-310-0000 20-39-310-0000 20-39-310-0000 20-39-310-0000 20-39-310-0000 20-39-310-0000 20-39-310-0000 20-39-310-0000 20-39-310-0000 20-39-310-0000 20-39-310-0000 20-39-310-0000 20-39-310-0000 20-39-310-0000 20-39-310-0000 20-39-310-0000 20-39-310-0000 20-39-310-0000 20-39-310-0000 20-39-310-0000 | 2015 W 69TH ST 6723 S THROOP ST 7725 S NORMAL AVE 412 W WINNECONNA PKWY 7821 S HALSTED ST 1319 W 79TH ST 7925 S EMERALD AVE 7641 S NORMAL AVE 8039 S PARNELL AVE 1272 W 74TH ST 6827 S ELIZABETH ST 6827 S ELIZABETH ST 1641 W 69TH ST 1719 S FIELDING AVE 7713 S ARCINE AVE 7719 S FIELDING AVE 7713 S RACINE AVE 7710 S PEORIA ST 7809 S HALSTED ST 7825 S HALSTED ST 7825 S HALSTED ST 7835 S HALSTED ST 7845 S HALSTED ST 7876 S FIELDING AVE 7710 S PEORIA ST 7890 S HALSTED ST 7876 S FIELDING AVE 7717 S PEORIA ST 7890 S HALSTED ST 7876 S FIELDING AVE 7717 S PEORIA ST 7890 S HALSTED ST 7878 S FIELDING AVE 7718 S PEORIA ST 7890 S HALSTED ST 7878 S FIELDING AVE 7719 S FIELDING AVE 7719 S FIELDING AVE 7711 S PERMELL AVE 1221 W 73RD PL 1229 W 69TH ST 1663 W 69TH ST 1663 W 69TH ST 1663 W 69TH ST 17714 S RACINE AVE 1045 W 79TH ST | Owned by City | RS-3 RT-4 B1-3 B1-2 RS-3 RT-4 B3-1 RS-3 RS-2 RS-3 RS-3 RS-3 RS-3 B1-2 B1-2 B1-1 RS-3 B1-3 B1-3 B1-3 B1-3 B1-3 B1-3 RT-4 RT-4 RT-4 RT-4 RS-3 RS-3 RS-3 RS-3 RS-3 RS-3 RS-3 RS-3 | 17 WEST ENGLEWOOD 17 GREATER GRAND CROSSING 17 GREATER GRAND CROSSING 17 GREATER GRAND CROSSING 17 AUBURN GRESHAM 17 AUBURN GRESHAM 17 AUBURN GRESHAM 17 GREATER GRAND CROSSING 17 WEST ENGLEWOOD 17 AUBURN GRESHAM 17 WEST ENGLEWOOD 17 AUBURN GRESHAM 18 WEST ENGLEWOOD 17 AUBURN GRESHAM | Verified Unverified | 10/11/2017 |
| 20-19-327-018-0000 20-20-306-011-0000 20-28-319-006-0000 20-28-321-008-0000 20-28-321-008-0000 20-28-321-008-0000 20-31-105-004-0000 20-33-101-012-0000 20-28-312-009-0000 20-29-131-018-0000 20-29-131-018-0000 20-29-131-018-0000 20-29-131-018-0000 20-29-131-018-0000 20-29-131-020-0000 20-29-130-0000 20-29-130-0000 20-29-130-0000 20-29-130-0000 20-29-130-0000 20-29-130-0000 20-29-130-0000 20-29-130-0000 20-29-130-0000 20-29-130-0000 20-29-130-0000 20-29-130-0000 20-28-321-0000 20-28-321-010-0000 20-28-321-010-0000 20-28-321-010-0000 20-28-321-010-0000 20-28-331-0000 20-28-331-0000 20-39-109-0000 20-39-109-0000 20-39-109-0000 20-39-109-0000 20-39-109-0000 20-39-109-0000 20-39-109-0000 20-19-323-009-0000 20-19-323-009-0000 20-19-412-020-0000 20-19-412-020-0000 20-19-422-003-0000 20-19-422-003-0000 20-19-422-003-0000 20-19-425-041-0000 20-29-318-040-0000 20-29-318-040-0000 20-29-318-040-0000 20-29-318-040-0000 | 2015 W 69TH ST 6723 S THROOP ST 7725 S NORMAL AVE 412 W WINNECONNA PKWY 7821 S HALSTED ST 1319 W 79TH ST 7925 S EMERALD AVE 7641 S NORMAL AVE 7641 S NORMAL AVE 7257 S ASHLAND AVE 8039 S PARNELL AVE 1272 W 74TH ST 6814 S ELIZABETH ST 16214 W 69TH ST 1641 W 69TH ST 1641 W 69TH ST 1641 W 79TH ST 334 W 79TH ST 334 W 79TH ST 334 W 79TH ST 7719 S PIELDING AVE 7713 S RACINE AVE 7713 S RACINE AVE 7713 S FALISTED ST 7809 S HALSTED ST 7809 S HALSTED ST 7809 S HALSTED ST 7815 S HALSTED ST 7825 S HALSTED ST 7825 S HALSTED ST 7835 S HALSTED ST 7836 S PARSELDING AVE 7931 S PARNELL AVE 1221 W 73RD PL 1229 W 69TH ST 1632 S PERMITLAGE 1643 W 69TH ST | Owned by City | RS-3 RT-4 B1-3 B1-2 RS-3 RS-4 B3-1 RS-3 RS-2 RS-3 RS-3 RS-3 B1-2 B1-2 B1-2 B1-2 B1-1 B5-3 B1-3 B1-3 B1-3 B1-3 B1-3 B1-3 B1-3 B1 | 17 WEST ENGLEWOOD 17 GREATER GRAND CROSSING 17 GREATER GRAND CROSSING 17 GREATER GRAND CROSSING 17 AUBURN GRESHAM 17 AUBURN GRESHAM 17 AUBURN GRESHAM 18 GREATER GRAND CROSSING 17 WEST ENGLEWOOD 17 AUBURN GRESHAM 17 WEST ENGLEWOOD 17 AUBURN GRESHAM 17 WEST ENGLEWOOD 17 WEST ENGLEWOOD 17 AUBURN GRESHAM 17 WEST ENGLEWOOD 17 AUBURN GRESHAM 17 WEST ENGLEWOOD 17 AUBURN GRESHAM 17 GREATER GRAND CROSSING | Verified Unverified | 10/11/2017 |
| 20-19-327-018-0000 20-20-306-011-0000 20-28-319-006-0000 20-28-320-013-0000 20-28-321-008-0000 20-32-105-004-0000 20-33-101-012-0000 20-33-101-012-0000 20-33-112-018-0000 20-29-115-009-0000 20-29-115-009-0000 20-20-315-010-0000 20-20-315-010-0000 20-20-315-010-0000 20-20-315-020-0000 20-29-310-0000 20-29-310-0000 20-29-310-0000 20-29-420-0000 20-29-420-0000 20-29-421-017-0000 20-28-312-001-0000 20-28-312-001-0000 20-28-312-001-0000 20-28-313-0000 20-28-318-010-0000 20-28-318-010-0000 20-28-318-010-0000 20-28-318-010-0000 20-28-318-010-0000 20-28-318-010-0000 20-29-19-025-0000 20-19-318-00000 20-29-19-025-0000 20-19-318-00000 20-29-318-010-0000 20-29-318-010-0000 20-29-318-010-0000 20-39-318-00000 20-39-318-000000 20-19-413-038-0000 20-19-412-020-0000 20-19-413-038-0000 20-19-412-020-0000 20-19-412-00000 20-19-412-00000 20-19-412-00000 20-19-425-001000 20-19-425-001000 20-19-425-0010000 20-19-425-0010000 20-19-425-00100000 20-19-425-00100000 20-19-425-0010000000000000000000000000000000000 | 2015 W 69TH ST 6723 S THROOP ST 7725 S NORMAL AVE 412 W WINNECONNA PKWY 7821 S HALSTED ST 1319 W 79TH ST 7925 S EMERALD AVE 7641 S NORMAL AVE 8039 S PARNELL AVE 1272 W 74TH ST 6827 S ELIZABETH ST 6827 S ELIZABETH ST 1641 W 69TH ST 1719 S FIELDING AVE 7713 S ARCINE AVE 7719 S FIELDING AVE 7713 S RACINE AVE 7710 S PEORIA ST 7809 S HALSTED ST 7825 S HALSTED ST 7825 S HALSTED ST 7835 S HALSTED ST 7845 S HALSTED ST 7876 S FIELDING AVE 7710 S PEORIA ST 7890 S HALSTED ST 7876 S FIELDING AVE 7717 S PEORIA ST 7890 S HALSTED ST 7876 S FIELDING AVE 7717 S PEORIA ST 7890 S HALSTED ST 7878 S FIELDING AVE 7718 S PEORIA ST 7890 S HALSTED ST 7878 S FIELDING AVE 7719 S FIELDING AVE 7719 S FIELDING AVE 7711 S PERMELL AVE 1221 W 73RD PL 1229 W 69TH ST 1663 W 69TH ST 1663 W 69TH ST 1663 W 69TH ST 17714 S RACINE AVE 1045 W 79TH ST | Owned by City | RS-3 RT-4 B1-3 B1-2 RS-3 RT-4 B3-1 RS-3 RS-2 RS-3 RS-3 RS-3 RS-3 B1-2 B1-2 B1-1 RS-3 B1-3 B1-3 B1-3 B1-3 B1-3 B1-3 RT-4 RT-4 RT-4 RT-4 RS-3 RS-3 RS-3 RS-3 RS-3 RS-3 RS-3 RS-3 | 17 WEST ENGLEWOOD 17 GREATER GRAND CROSSING 17 GREATER GRAND CROSSING 17 GREATER GRAND CROSSING 17 AUBURN GRESHAM 17 AUBURN GRESHAM 17 AUBURN GRESHAM 17 GREATER GRAND CROSSING 17 WEST ENGLEWOOD 17 AUBURN GRESHAM 17 WEST ENGLEWOOD 17 AUBURN GRESHAM 18 WEST ENGLEWOOD 17 AUBURN GRESHAM | Verified Unverified | 10/11/2017 |

| 20-33-112-040-0000 | 508 W 81ST ST | Owned by City - | RS-3 | 17 CHATHAM | Verified | 11/10/2005 - |
|------------------------------------------|---------------------------------------------|------------------------------------|--------------|------------------------------------------------|----------------------------------|--------------|
| 20-28-332-019-0000 | 7820 S STEWART AVE | Owned by City - | RT-4 | 17 GREATER GRAND CROSSING | Verified | 10/23/2013 - |
| 20-33-102-046-0000 | 651 W 79TH ST | Owned by City - | B1-2 | 17 AUBURN GRESHAM | Verified | 4/23/2002 - |
| 20-28-318-008-0000 20-29-132-058-0000 | 7715 S FIELDING AVE 7416 S RACINE AVE | Owned by City - Owned by City - | RT-4 B1-1 | 17 GREATER GRAND CROSSING 17 WEST ENGLEWOOD | Unverified Unverified | - |
| 20-29-421-022-0000 | 7730 S PEORIA ST | Owned by City - | RS-3 | 17 AUBURN GRESHAM | Unverified | |
| 20-28-318-019-0000 | 7743 S FIELDING AVE | Owned by City - | RT-4 | 17 GREATER GRAND CROSSING | Unverified | _ |
| 20-28-318-027-0000 | 7720 S NORMAL AVE | Owned by City - | RT-4 | 17 GREATER GRAND CROSSING | Unverified | |
| 20-28-318-029-0000 | 7724 S NORMAL AVE | Owned by City - | RT-4 | 17 GREATER GRAND CROSSING | Unverified | |
| 20-28-319-016-0000 | 7759 S NORMAL AVE | Owned by City - | RT-4 | 17 GREATER GRAND CROSSING | Unverified | |
| 20-28-320-014-0000 | 418 W WINNECONNA PKWY | Owned by City - | RT-4 | 17 GREATER GRAND CROSSING | Unverified | |
| 20-28-321-005-0000 | 7811 S HALSTED ST | Owned by City - | B1-3 | 17 AUBURN GRESHAM | Verified | 2/11/1987 - |
| 20-28-321-006-0000 20-32-104-007-0000 | 7813 S HALSTED ST | Owned by City - | B1-3 | 17 AUBURN GRESHAM | Unverified Verified | |
| 20-32-104-007-0000 | 1341 W 79TH ST 1335 W 79TH ST | Owned by City - Owned by City - | B1-2 B1-2 | 17 AUBURN GRESHAM 17 AUBURN GRESHAM | Unverified | 5/18/1999 - |
| 20-32-106-002-0000 | 1253 W 79TH ST | Owned by City - | B1-1 | 17 AUBURN GRESHAM | Unverified | |
| 20-32-106-004-0000 | 1245 W 79TH ST | Owned by City - | B1-1 | 17 AUBURN GRESHAM | Unverified | _ |
| 20-28-321-014-0000 | 7847 S HALSTED ST | Owned by City - | B1-3 | 17 AUBURN GRESHAM | Unverified | |
| 20-29-216-005-0000 | 7315 S RACINE AVE | Owned by City - | B1-1 | 17 ENGLEWOOD | Unverified | |
| 20-33-101-025-0000 | 7914 S UNION AVE | Owned by City - | RS-3 | 17 AUBURN GRESHAM | Unverified | = - |
| 20-28-318-006-0000 | 7711 S FIELDING AVE | Owned by City - | RT-4 | 17 GREATER GRAND CROSSING | Unverified | |
| 20-29-129-030-0000 | 1274 W 74TH ST | Owned by City - | RS-2 | 17 WEST ENGLEWOOD | Unverified | |
| 20-19-424-033-0000 | 7020 S WINCHESTER AVE | Owned by City - | RS-3 | 17 WEST ENGLEWOOD | Verified | 2/24/2017 - |
| 20-20-315-027-0000 | 6818 S RACINE AVE | Owned by City - | B1-1 | 17 WEST ENGLEWOOD | Unverified | |
| 20-20-315-002-0000 20-29-219-031-0000 | 6807 S ELIZABETH ST 7348 S MORGAN ST | Owned by City - Owned by City - | RS-3 RS-3 | 17 WEST ENGLEWOOD 17 ENGLEWOOD | Unverified Unverified | - |
| 20-29-219-034-0000 | 7356 S MORGAN ST | Owned by City - | RS-3 | 17 ENGLEWOOD 17 ENGLEWOOD | | |
| 20-29-306-016-0000 | 7645 S BISHOP ST | Owned by City - | RS-3 | 17 AUBURN GRESHAM | Verified | 10/5/2017 - |
| 20-29-430-029-0000 | 846 W 79TH ST | Owned by City - | B1-2 | 17 AUBURN GRESHAM | Unverified | |
| 20-20-314-028-0000 | 6820 S ELIZABETH ST | Owned by City - | RS-3 | 17 WEST ENGLEWOOD | Unverified | _ |
| 20-19-411-043-0000 | 1806 W 69TH ST | Owned by City - | RS-3 | 17 WEST ENGLEWOOD | Unverified | |
| 20-28-318-015-0000 | 7735 S FIELDING AVE | Owned by City - | RT-4 | 17 GREATER GRAND CROSSING | Unverified | |
| 20-28-318-016-0000 | 7737 S FIELDING AVE | Owned by City - | RT-4 | 17 GREATER GRAND CROSSING | Unverified | |
| 20-28-318-017-0000 | 7739 S FIELDING AVE | Owned by City - | RT-4 | 17 GREATER GRAND CROSSING | Unverified | |
| 20-29-422-032-0000 | 7752 S GREEN ST | Owned by City - | RS-3 | 17 AUBURN GRESHAM | Unverified | |
| 20-28-319-008-0000 | 7735 S NORMAL AVE | Owned by City - | RT-4 | 17 GREATER GRAND CROSSING | Unverified | |
| 20-28-320-015-0000 | 426 W WINNECONNA PKWY | Owned by City - | RT-4 | 17 GREATER GRAND CROSSING | Unverified | |
| 20-32-105-002-0000 | 1317 W 79TH ST | Owned by City - | B1-2 | 17 AUBURN GRESHAM | Unverified | - |
| 20-29-216-004-0000 | 7309 S RACINE AVE | Owned by City - | RS-3 | 17 ENGLEWOOD | Unverified | - |
| 20-29-216-006-0000 | 7317 S RACINE AVE | Owned by City - | B1-1 RS-2 | 17 ENGLEWOOD 17 WEST ENGLEWOOD | Unverified Unverified | - |
| 20-30-207-008-0000 20-33-112-014-0000 | 7123 S MARSHFIELD AVE 8025 S PARNELL AVE | Owned by City - Owned by City - | RS-2 RS-3 | 17 CHATHAM | Unverified | |
| 20-33-112-014-0000 | 514 W 81ST ST | Owned by City - | RS-3 | 17 CHATHAM | Unverified | |
| 20-28-318-002-0000 | 7703 S FIELDING AVE | Owned by City - | RT-4 | 17 GREATER GRAND CROSSING | Unverified | _ |
| 20-28-318-005-0000 | 7709 S FIELDING AVE | Owned by City - | RT-4 | 17 GREATER GRAND CROSSING | Unverified | |
| 20-29-401-003-0000 | 7507 S MAY ST | Owned by City - | RS-3 | 17 AUBURN GRESHAM | Unverified | - |
| 20-19-408-031-0000 | 6834 S WINCHESTER AVE | Owned by City - | RS-3 | 17 WEST ENGLEWOOD | Unverified | = - |
| 20-19-410-008-0000 | 6819 S WOLCOTT AVE | Owned by City - | RS-3 | 17 WEST ENGLEWOOD | Unverified | |
| 20-20-314-014-0000 | 6837 S THROOP ST | Owned by City - | RS-3 | 17 WEST ENGLEWOOD | Unverified | |
| 20-19-425-013-0000 | 7031 S WINCHESTER AVE | Owned by City - | RS-3 | 17 WEST ENGLEWOOD | Unverified | |
| 20-29-316-021-0000 | 7718 S RACINE AVE | Owned by City - | B1-1 | 17 AUBURN GRESHAM | Unverified | |
| 20-29-318-035-0000 | 1462 W 79TH ST | Owned by City - | B1-2 | 17 AUBURN GRESHAM | Unverified | - |
| 20-20-310-029-0000 | 6826 S BISHOP ST | Owned by City - | RS-3 | 17 WEST ENGLEWOOD | Unverified | - |
| 20-19-426-025-0000 20-19-418-005-0000 | 7000 S HONORE ST 1849 W 69TH ST | Owned by City - Owned by City - | RS-3 RS-3 | 17 WEST ENGLEWOOD 17 WEST ENGLEWOOD | Unverified Unverified | |
| 20-19-421-008-0000 | 1707 W 69TH ST | Owned by City - | RS-3 | 17 WEST ENGLEWOOD | Unverified | |
| 20-28-318-012-0000 | 7733 S FIELDING AVE | Owned by City - | RT-4 | 17 GREATER GRAND CROSSING | Partially Verified | _ |
| 20-19-430-046-0000 | 1644 W 71ST ST | Owned by City - | RS-3 | 17 WEST ENGLEWOOD | Unverified | |
| 20-20-327-012-0000 | 7031 S BISHOP ST | Owned by City - | RS-3 | 17 WEST ENGLEWOOD | Unverified | |
| 20-28-318-007-0000 | 7713 S FIELDING AVE | Owned by City - | RT-4 | 17 GREATER GRAND CROSSING | Partially Verified | |
| 20-19-411-040-0000 | 1816 W 69TH ST | Owned by City - | RS-3 | 17 WEST ENGLEWOOD | Unverified | |
| 20-19-410-041-0000 | 1846 W 69TH ST | Owned by City - | RS-3 | 17 WEST ENGLEWOOD | Unverified | |
| 20-20-305-016-0000 | 6731 S ADA ST | Owned by City - | RS-3 | 17 WEST ENGLEWOOD | Partially Verified | - |
| 20-30-203-029-0000 | 6930 S WOLCOTT AVE 7159 S HONORE ST | Owned by City - Owned by City - | RS-3 RS-2 | 17 WEST ENGLEWOOD 17 WEST ENGLEWOOD | Unverified Unverified | - |
| 20-19-412-042-0000 | 1742 W 69TH ST | Owned by City - | RS-3 | 17 WEST ENGLEWOOD | Partially Verified | |
| 20-19-417-008-0000 | 6923 S WINCHESTER AVE | Owned by City - | RS-3 | 17 WEST ENGLEWOOD | Unverified | _ |
| 20-19-408-041-0000 | 1936 W 69TH ST | Owned by City - | RS-3 | 17 WEST ENGLEWOOD | Unverified | |
| 20-19-422-019-0000 | 6937 S PAULINA ST | Owned by City - | RS-3 | 17 WEST ENGLEWOOD | Partially Verified | |
| 20-20-304-029-0000 | 6718 S ADA ST | Owned by City - | RS-3 | 17 WEST ENGLEWOOD | Partially Verified | |
| 20-19-422-037-0000 | 6934 S MARSHFIELD AVE | Owned by City - | RS-3 | 17 WEST ENGLEWOOD | Partially Verified | |
| 20-30-215-019-0000 | 7245 S MARSHFIELD AVE | Owned by City - | RS-2 | 17 WEST ENGLEWOOD | Unverified | - |
| 20-19-421-039-0000 | 6942 S PAULINA ST | Owned by City - | RS-3 | 17 WEST ENGLEWOOD | Unverified | |
| 20-19-419-033-0000 | 6922 S WOOD ST 7530 S HALSTED ST | Owned by City - Owned by City - | RS-3 B1-2 | 17 WEST ENGLEWOOD 17 AUBURN GRESHAM | Unverified Unverified | - |
| 20-29-407-026-0000 20-30-205-037-0000 | 7530 S HALSTED ST 7132 S PAULINA ST | Owned by City - Owned by City - | RS-2 | 17 AUBURN GRESHAM 17 WEST ENGLEWOOD | Unverified | - |
| 20-29-218-026-0000 | 7302 S CARPENTER ST | Owned by City - | RS-2 RS-3 | 17 ENGLEWOOD | Unverified | |
| 20-20-324-004-0000 | 7009 S ASHLAND AVE | Owned by City - | RS-2 | 17 WEST ENGLEWOOD | Partially Verified | |
| 20-28-414-024-0000 | 7740 S VINCENNES AVE | Owned by City - | C1-2 | 17 GREATER GRAND CROSSING | Unverified | |
| 20-28-318-042-0000 | 7706 S NORMAL AVE | Owned by City - | RT-4 | 17 GREATER GRAND CROSSING | Partially Verified | |
| 19-24-424-001-0000 | 7001 S TALMAN AVE | Owned by City - | RS-3 | 17 CHICAGO LAWN | Unverified | |
| 20-19-417-007-0000 | 6921 S WINCHESTER AVE | Owned by City - | RS-3 | 17 WEST ENGLEWOOD | Unverified | |
| 20-20-208-006-0000 | 6414 S RACINE AVE | Owned by City - | POS-1 | 17 WEST ENGLEWOOD | Partially Verified | |
| 20-20-305-030-0000 | 6726 S THROOP ST | Owned by City - | RS-3 | 17 WEST ENGLEWOOD | Unverified | |
| 20-33-112-033-0000 | 502 W 81ST ST | Owned by City - | RS-3 | 17 CHATHAM | Partially Verified | - |
| 20-19-430-032-0000 20-29-216-013-0000 | 7028 S MARSHFIELD AVE 7333 S RACINE AVE | Owned by City - Owned by City - | RS-3 B1-1 | 17 WEST ENGLEWOOD 17 ENGLEWOOD | Unverified Unverified | |
| 20-29-216-013-0000 | 7114 S MARSHFIELD AVE | Owned by City - | RS-2 | 17 ENGLEWOOD 17 WEST ENGLEWOOD | Unverified | |
| 20-29-132-059-0000 | 7418 S RACINE AVE | Owned by City - | B1-1 | 17 WEST ENGLEWOOD | Unverified | |
| 20-32-201-001-0000 | 1123 W 79TH ST | Owned by City - | B1-2 | 17 AUBURN GRESHAM | Unverified | |
| 20-19-418-004-0000 | 1851 W 69TH ST | Owned by City - | RS-3 | 17 WEST ENGLEWOOD | Unverified | - |
| 20-19-336-037-0000 | 2024 W 70TH PL | Owned by City - | RS-2 | 17 WEST ENGLEWOOD | Unverified | - |
| 20-29-415-023-0000 | 7620 S HALSTED ST | Owned by City - | B1-2 | 17 AUBURN GRESHAM | Unverified | - |
| 20-19-412-043-0000 | 1740 W 69TH ST | Owned by City - | RS-3 | 17 WEST ENGLEWOOD | Unverified | - |
| 20-33-104-018-0000 | 7926 S PARNELL AVE | Owned by City - | RS-3 | 17 CHATHAM | Partially Verified | - |
| 20-29-126-024-0000 | 1450 W 74TH ST | Owned by City - | RS-2 | 17 WEST ENGLEWOOD | Unverified | - |
| 20-20-313-020-0000 | 6802 S THROOP ST | Owned by City - | RS-3 | 17 WEST ENGLEWOOD | Partially Verified | - |
| 20-20-315-030-0000 20-19-408-038-0000 | 6826 S RACINE AVE 1942 W 69TH ST | Owned by City - Owned by City - | B1-1 RS-3 | 17 WEST ENGLEWOOD 17 WEST ENGLEWOOD | Partially Verified Unverified | - |
| 20-19-408-038-0000 | 7800 S MAY ST | Owned by City - | RS-3 | 17 AUBURN GRESHAM | Partially Verified | |
| 20-19-422-006-0000 | 1645 W 69TH ST | Owned by City - | RS-3 | 17 WEST ENGLEWOOD | Unverified | - |
| | | | | | | |
| | | | | | | |

| 20-28-414-023-0000 20-19-301-041-0000 | | | | | | | |
|----------------------------------------------------------------------------------------------------------------------------------------------------------------------------------------------------------------------------------------------------------------------------------------------------------------------------------------------------------------------------------------------------------------------------------------------------------------------------------------------------------------------------------------------------------------------------------------------------------------------------------------------------------------------------------------------------------------------------------------------------------------------------------------------------------------------------------------------------------------------------------------------------------------------------------------------------------------------------------------------------------------------------------------------------------------------------------------------------------------------------------------------------------------------------------------------------------------------------------------------------------------------------------------------------------------------------------------------------------------------------------------------------------------------------------------------------------------------------------------------------------------------------------------------------------------------------------------------------------------------------------------------------------------------------------------------------------------------------------------------------------------------------------------------------------------------------------------------------------------------------------------------|--------------------------------------------------------------------------------------------------------------------------------------------------------------------------------------------------------------------------------------------------------------------------------------------------------------------------------------------------------------------------------------------------------------------------------------------------------------------------------------------------------------------------------------------------------------------------------------------------------------------------------------------------------------------------------------------------------------------------------------------------------------------------------------------------------------------------------------------------------------------------------------------------------------------------------------------------------------------------------------------------------------------------------------------------------------------------------------------------------------------------------------------------------------------------------------------------------------------------------------------------------------------------------------------------------------------------------------------------------------------------------------------------------------------------------------------------------------------------------------------------------------------------------------------------------------------------------------------------------------------------------------------------------------------------------------------------------------------------------------------------------------------------------------------------------------------------------------------------------------------------------------------------------------------------------------------------------------------------------------------------------------------------------------------------------------------------------------------------------------------------------|--------------------------------------------------------------------------------------------------------------------------------------------------------------------------------------------------------------------------------------------------------------------------------------------------------------------------------------------------------------------------------------------------------------------------------------------------------------------------------------------------------------------------------------------------------------------------------------------------------------------------------------------------------------------------------------------------------------------------------------------------------------------------------------------------------------------------------------------------------------------------------------------------------------------------------------------------------------------------------------------------------------------------------------------------------------------------------------------------------------------------------------------------------------------------------------------------------------------------------------------------------------------------------------------------------------------------------------------------------------------------------------------------------------------------------------------------------------------------------------------------------------------------------------------------------------------------------------------------------------------------------------------------------------------------------------------------------------------------------------------------------------------------------------------------------------------------------------------------------------------------------------------------------------------------------------------------------------------------------------------------------------------------------------------------------------------------------------------------------------------------------|--------------------------------------------------------------------------------------------------------------------------------------------------------------|----------------------------------------------------------------------------------------------------------------------------------------------------------------------------------------------------------------------------------------------------------------------------------------------------------------------------------------------------------------------------------------------------------------------------------------------------------------------------------------------------------------------------------------------------------------------------------------------------------------------------------------------------------------------------------------------------------------------------------------------------------------------------------------------------------------------------------------------------------------------------------------------------------------------------------------------------------------------------------------------------------------------------------------------------------------------------------------------------------------------------------------------------------------------------------------------------------------------------------------------------------------------------------------------------------------------------------------------------------------------------------------------------------------------------------------------------------------------|----------------------------------------------------------------------------------------------------------------------------------------------------------------------------------------------------------------------------------------------------------------------------------------------------------------------------------------------------------------------------------------------------------------------------------------------------------------------------------------------------------------------------------------------------------------------------------------------------------------------------------------------------------------------------------------------------------------------------------------------------------------------------------------------------------------------------------------------------------------------------------------------------------------------------------------------------------------------------------------------------------------------------------------------------------------------------------------------------------------------------------------------------------------------------------------------------------------------------------------------------------------------------------------------------------------------------------------------------------------------------------------------------------------------------------------------------------------------------------------------------------------------------------------------------------------------------------------------------------------------------------------------------------------------------------------------------------------------------------------------------------------------------------------------------------------------------------------------------------------------------------------------------------------------------------------------------------------------------------------------------------------------------------------------------------------------------------------------------------------------------------------------------------------------------------------------------------------------------------------------------------------------------------------------------------------------------------------------------------------------------------------------------------------------------------------------------------------------------------|-----------------------------------------|---|
| 20-19-301-041-0000 | 7738 S VINCENNES AVE | Owned by City - | C1-2 | 17 GREATER GRAND CROSSING | Unverified | - | |
| | 6754 S OAKLEY AVE | Owned by City - | RS-2 | 17 CHICAGO LAWN | Unverified | - | |
| 20-19-411-037-0000 | 1824 W 69TH ST | Owned by City - | RS-3 | 17 WEST ENGLEWOOD | Unverified | - | |
| 20-29-216-008-0000 20-20-315-024-0000 | 7321 S RACINE AVE 6810 S RACINE AVE | Owned by City - Owned by City - | B1-1 RS-3 | 17 ENGLEWOOD 17 WEST ENGLEWOOD | Unverified Unverified | - | |
| 20-30-432-037-0000 | 1736 W 79TH ST | Owned by City - | B1-1 | 17 AUBURN GRESHAM | Partially Verified | - | |
| 20-30-215-018-0000 | 7243 S MARSHFIELD AVE | Owned by City - | RS-2 | 17 WEST ENGLEWOOD | Unverified | - | |
| 20-32-104-008-0000 | 1339 W 79TH ST | Owned by City - | B1-2 | 17 AUBURN GRESHAM | Unverified | - | |
| 20-29-216-011-0000 | 7329 S RACINE AVE | Owned by City - | B1-1 | 17 ENGLEWOOD | Unverified | - | - |
| 20-19-422-010-0000 | 6915 S PAULINA ST | Owned by City - | RS-3 | 17 WEST ENGLEWOOD | Partially Verified | - | |
| 20-33-112-047-0000 20-20-306-037-0000 | 511 W 80TH ST 6744 S ELIZABETH ST | Owned by City - Owned by City - | RS-3 RS-3 | 17 CHATHAM 17 WEST ENGLEWOOD | Unverified Unverified | - | |
| 20-19-422-041-0000 | 6942 S MARSHFIELD AVE | Owned by City - | RS-3 | 17 WEST ENGLEWOOD | Unverified | = . | |
| 20-32-106-003-0000 | 1247 W 79TH ST | Owned by City - | B1-1 | 17 AUBURN GRESHAM | Unverified | - | |
| 20-33-112-039-0000 | 506 W 81ST ST | Owned by City - | RS-3 | 17 CHATHAM | Partially Verified | - | |
| 20-19-422-005-0000 | 1647 W 69TH ST | Owned by City - | RS-3 | 17 WEST ENGLEWOOD | Unverified | - | - |
| 20-19-416-014-0000 | 6957 S DAMEN AVE | Owned by City - | RS-3 | 17 WEST ENGLEWOOD | Unverified | - | |
| 20-33-112-041-0000 20-29-132-050-0000 | 510 W 81ST ST 1220 W 74TH PL | Owned by City - Owned by City - | RS-3 RS-2 | 17 CHATHAM 17 WEST ENGLEWOOD | Partially Verified Unverified | _ | |
| 20-28-318-028-0000 | 7722 S NORMAL AVE | Owned by City - | RT-4 | 17 GREATER GRAND CROSSING | Partially Verified | = . | |
| 20-33-105-009-0000 | 7921 S PARNELL AVE | Owned by City - | RS-3 | 17 CHATHAM | Unverified | - | |
| 20-20-310-018-0000 | 6843 S LAFLIN ST | Owned by City - | RS-3 | 17 WEST ENGLEWOOD | Partially Verified | - | |
| 20-33-115-008-0000 | 8023 S VINCENNES AVE | Owned by City - | RS-3 | 17 CHATHAM | Partially Verified | - | |
| 20-19-326-004-0000 20-19-430-039-0000 | 2116 W 69TH PL 1648 W 71ST ST | Owned by City - Owned by City - | RS-2 RS-3 | 17 WEST ENGLEWOOD 17 WEST ENGLEWOOD | Unverified Unverified | _ | |
| 20-20-306-012-0000 | 6726 S THROOP ST | Owned by City - | RS-3 | 17 WEST ENGLEWOOD | Partially Verified | - · · · · · · · · · · · · · · · · · · · | |
| 20-29-220-006-0000 | 7315 S MORGAN ST | Owned by City - | RS-3 | 17 ENGLEWOOD | Unverified | - | |
| 20-19-418-007-0000 | 1843 W 69TH ST | Owned by City - | RS-3 | 17 WEST ENGLEWOOD | Unverified | = | |
| 20-33-111-004-0000 | 537 W 80TH ST | Owned by City - | RS-3 | 17 CHATHAM | Unverified | - | |
| 20-29-220-007-0000 | 7319 S MORGAN ST | Owned by City - | RS-3 | 17 ENGLEWOOD | Unverified | - | |
| 20-33-112-010-0000 20-20-326-041-0000 | 8017 S PARNELL AVE 1440 W 71ST ST | Owned by City - Owned by City - | RS-3 RS-3 | 17 CHATHAM 17 WEST ENGLEWOOD | Unverified Partially Verified | - | |
| 20-30-209-015-0000 | 7237 S WINCHESTER AVE | Owned by City - | RS-2 | 17 WEST ENGLEWOOD 17 WEST ENGLEWOOD | Unverified | | |
| 20-20-312-024-0000 | 6812 S ADA ST | Owned by City - | RS-3 | 17 WEST ENGLEWOOD | Unverified | - | _ |
| 20-19-426-029-0000 | 7010 S HONORE ST | Owned by City - | RS-3 | 17 WEST ENGLEWOOD | Partially Verified | = | |
| 20-30-214-024-0000 | 7200 S MARSHFIELD AVE | Owned by City - | RS-2 | 17 WEST ENGLEWOOD | Unverified | - | |
| 20-20-307-009-0000 | 6745 S ELIZABETH ST | Owned by City - | RS-3 | 17 WEST ENGLEWOOD | Partially Verified | - | |
| 20-20-326-010-0000 | 7029 S LAFLIN ST 7402 S PEORIA ST | Owned by City - | RS-3 RS-3 | 17 WEST ENGLEWOOD 17 ENGLEWOOD | Partially Verified | - | |
| 20-29-228-019-0000 20-33-112-001-0000 | 525 W 80TH ST | Owned by City - Owned by City - | RS-3 | 17 CHATHAM | Partially Verified Unverified | | |
| 20-33-115-009-0000 | 8029 S VINCENNES AVE | Owned by City - | RS-3 | 17 CHATHAM | Unverified | - | _ |
| 20-28-414-025-0000 | 7744 S VINCENNES AVE | Owned by City - | C1-2 | 17 GREATER GRAND CROSSING | Unverified | - | |
| 20-19-415-029-0000 | 6816 S ASHLAND AVE | Owned by City - | B3-2 | 17 WEST ENGLEWOOD | Unverified | - | |
| 20-29-133-002-0000 | 1279 W 74TH PL | Owned by City - | RS-2 | 17 WEST ENGLEWOOD | Partially Verified | - | |
| 20-28-319-004-0000 | 7719 S NORMAL AVE | Owned by City - | RT-4 RS-3 | 17 GREATER GRAND CROSSING 17 CHATHAM | Unverified Unverified | - | |
| 20-33-112-029-0000 20-29-216-009-0000 | 8034 S NORMAL AVE 7325 S RACINE AVE | Owned by City - Owned by City - | R3-3 B1-1 | 17 ENGLEWOOD | Unverified | | |
| 20-19-312-006-0000 | 6815 S OAKLEY AVE | Owned by City - | RS-2 | 17 CHICAGO LAWN | Unverified | - | _ |
| 20-19-421-005-0000 | 1713 W 69TH ST | Owned by City - | RS-3 | 17 WEST ENGLEWOOD | Unverified | = | |
| 20-33-112-013-0000 | 8023 S PARNELL AVE | Owned by City - | RS-3 | 17 CHATHAM | Partially Verified | - | |
| 20-28-318-004-0000 | 7707 S FIELDING AVE | Owned by City - | RT-4 | 17 GREATER GRAND CROSSING | Partially Verified | - | - |
| 20-30-214-014-0000 20-19-422-004-0000 | 7237 S PAULINA ST 1651 W 69TH ST | Owned by City - Owned by City - | RS-2 RS-3 | 17 WEST ENGLEWOOD 17 WEST ENGLEWOOD | Unverified Unverified | - | |
| | 1031 W 0311131 | Owned by City - | | | | - | |
| | 6944 S BELL AVE | Owned by City - | RS-2 | 17 CHICAGO LAWN | Unverified | - | |
| 20-19-323-039-0000 20-19-426-019-0000 | 6944 S BELL AVE 7043 S WOLCOTT AVE | Owned by City - Owned by City - | RS-2 RS-3 | 17 CHICAGO LAWN 17 WEST ENGLEWOOD | Unverified Partially Verified | - | |
| 20-19-323-039-0000 | | | | | | - - | |
| 20-19-323-039-0000 20-19-426-019-0000 20-30-121-048-0000 20-19-422-039-0000 | 7043 S WOLCOTT AVE 7358 S SEELEY AVE 6938 S MARSHFIELD AVE | Owned by City - Owned by City - Owned by City - | RS-3 RS-2 RS-3 | 17 WEST ENGLEWOOD 17 WEST ENGLEWOOD 17 WEST ENGLEWOOD | Partially Verified Partially Verified Unverified | - | |
| 20-19-323-039-0000 20-19-426-019-0000 20-30-121-048-0000 20-19-422-039-0000 20-20-314-010-0000 | 7043 S WOLCOTT AVE 7358 S SEELEY AVE 6938 S MARSHFIELD AVE 6827 S THROOP ST | Owned by City - Owned by City - Owned by City - Owned by City - | RS-3 RS-2 RS-3 RS-3 | 17 WEST ENGLEWOOD 17 WEST ENGLEWOOD 17 WEST ENGLEWOOD 17 WEST ENGLEWOOD | Partially Verified Partially Verified Unverified Unverified | - | |
| 20-19-323-039-0000 20-19-426-019-0000 20-30-121-048-0000 20-19-422-039-0000 20-20-314-010-0000 20-33-112-002-0000 | 7043 S WOLCOTT AVE 7358 S SEELEY AVE 6938 S MARSHFIELD AVE 6827 S THROOP ST 523 W 80TH ST | Owned by City - | RS-3 RS-2 RS-3 RS-3 RS-3 | 17 WEST ENGLEWOOD 17 WEST ENGLEWOOD 17 WEST ENGLEWOOD 17 WEST ENGLEWOOD 17 CHATHAM | Partially Verified Partially Verified Unverified Unverified Unverified | | |
| 20-19-323-039-0000 20-19-426-019-0000 20-30-121-048-0000 20-19-422-039-0000 20-20-314-010-0000 20-33-112-002-0000 20-28-311-005-0000 | 7043 S WOLCOTT AVE 7358 S SELEY AVE 6938 S MARSHFIELD AVE 6827 S THROOP ST 523 W 80TH ST 7600 S NORMAL AVE | Owned by City - | RS-3 RS-2 RS-3 RS-3 RS-3 RT-4 | 17 WEST ENGLEWOOD 17 WEST ENGLEWOOD 17 WEST ENGLEWOOD 17 WEST ENGLEWOOD 17 CHATHAM 17 GREATER GRAND CROSSING | Partially Verified Partially Verified Unverified Unverified Unverified Unverified Partially Verified | | |
| 20-19-323-039-0000 20-19-426-019-0000 20-30-121-048-0000 20-19-422-039-0000 20-20-314-010-0000 20-33-112-002-0000 | 7043 S WOLCOTT AVE 7358 S SEELEY AVE 6938 S MARSHFIELD AVE 6827 S THROOP ST 523 W 80TH ST | Owned by City - | RS-3 RS-2 RS-3 RS-3 RS-3 | 17 WEST ENGLEWOOD 17 WEST ENGLEWOOD 17 WEST ENGLEWOOD 17 WEST ENGLEWOOD 17 CHATHAM | Partially Verified Partially Verified Unverified Unverified Unverified | | |
| 20-19-323-039-0000 20-19-426-019-0000 20-30-121-048-0000 20-19-422-039-0000 20-20-314-010-0000 20-33-112-002-0000 20-28-311-005-0000 20-29-319-036-0000 | 7043 S WOLCOTT AVE 7358 S SEELEY AVE 6938 S MARSHIELD AVE 6827 S THROOP ST 523 W 80TH ST 7600 S NORMAL AVE 7302 S MORGAN ST | Owned by City - | RS-3 RS-2 RS-3 RS-3 RS-3 RT-4 RS-3 | 17 WEST ENGLEWOOD 17 WEST ENGLEWOOD 17 WEST ENGLEWOOD 17 WEST ENGLEWOOD 17 CHATHAM 17 GREATER GRAND CROSSING 17 ENGLEWOOD | Partially Verified Partially Verified Unverified Unverified Unverified Partially Verified Unverified | | |
| 20-19-323-039-0000 20-19-426-019-0000 20-30-121-048-0000 20-19-422-039-0000 20-20-314-010-0000 20-33-112-002-0000 20-28-311-005-0000 20-29-219-036-0000 20-20-307-028-0000 20-30-20-046-0000 20-30-200-046-0000 | 7043 S WOLCOTT AVE 7358 S SEELEY AVE 6938 S MARSHIELD AVE 6827 S THROOP ST 523 W 80TH ST 7600 S NORMAL AVE 7302 S MORGAN ST 6756 S RACINE AVE 7114 S PAULINA ST 7158 S WINCHESTER AVE | Owned by City | RS-3 RS-2 RS-3 RS-3 RS-3 RT-4 RS-3 RS-3 RS-2 RS-2 | 17 WEST ENGLEWOOD 17 WEST ENGLEWOOD 17 WEST ENGLEWOOD 17 WEST ENGLEWOOD 17 CHATHAM 17 GREATER GRAND CROSSING 17 ENGLEWOOD 17 WEST ENGLEWOOD 17 WEST ENGLEWOOD 17 WEST ENGLEWOOD 17 WEST ENGLEWOOD | Partially Verified Partially Verified Unverified Unverified Unverified Partially Verified Unverified Unverified Unverified Unverified Unverified Unverified | | |
| 20-19-323-039-0000 20-19-426-019-0000 20-39-121-048-0000 20-19-422-039-0000 20-20-314-010-0000 20-28-311-005-0000 20-28-311-005-0000 20-29-219-036-0000 20-20-307-028-0000 20-30-200-046-0000 20-19-420-004-0000 | 7043 S WOLCOTT AVE 7358 S SEELEY AVE 6938 S MARSHIELD AVE 6827 S THROOP ST 523 W 80TH ST 7600 S NORMAL AVE 7302 S MORGAN ST 6756 S RACINE AVE 7114 S PAULINA ST 1758 S WINCHESTER AVE 1751 W 69TH ST | Owned by City | RS-3 RS-2 RS-3 RS-3 RS-3 RT-4 RS-3 RS-3 RS-2 RS-2 | 17 WEST ENGLEWOOD 17 WEST ENGLEWOOD 17 WEST ENGLEWOOD 17 CHATHAM 17 GREATER GRAND CROSSING 17 ENGLEWOOD 17 WEST ENGLEWOOD | Partially Verified Partially Verified Unverified Unverified Unverified Partially Verified Unverified Unverified Unverified Unverified Unverified Unverified Unverified | | |
| 20-19-323-039-0000 20-19-426-019-0000 20-30-121-048-0000 20-19-422-039-0000 20-20-31-4-010-0000 20-33-112-002-0000 20-28-311-005-0000 20-29-219-036-0000 20-20-307-028-0000 20-30-205-047-0000 20-30-205-047-0000 20-30-205-047-0000 20-313-030-0000 | 7043 S WOLCOTT AVE 7358 S SEELEY AVE 6938 S MARSHFIELD AVE 6827 S THROOP ST 523 W 80TH ST 7600 S NORMAL AVE 7302 S MORGAN ST 6756 S RACINE AVE 7114 S PAULINA ST 7158 S WINCHESTER AVE 1751 W 69TH ST 6830 S THROOP ST | Owned by City - | RS-3 RS-2 RS-3 RS-3 RS-3 RT-4 RS-3 RS-3 RS-2 RS-2 RS-3 RS-3 | 17 WEST ENGLEWOOD 17 WEST ENGLEWOOD 17 WEST ENGLEWOOD 17 WEST ENGLEWOOD 17 CHATHAM 17 GREATER GRAND CROSSING 17 ENGLEWOOD 17 WEST ENGLEWOOD | Partially Verified Partially Verified Unverified Unverified Unverified Partially Verified Unverified Unverified Unverified Unverified Unverified Unverified Unverified Unverified Unverified | | |
| 20-19-323-039-0000 20-19-426-019-0000 20-30-121-048-0000 20-19-422-039-0000 20-20-314-010-0000 20-33-112-002-0000 20-28-311-005-0000 20-29-219-036-0000 20-20-307-028-0000 20-30-026-047-0000 20-30-205-047-0000 20-19-420-004-0000 20-19-420-004-0000 20-20-313-030-0000 20-28-300-012-0000 | 7043 S WOLCOTT AVE 7358 S SEELEY AVE 6938 S MARSHIELD AVE 6827 S THROOP ST 523 W 80TH ST 7600 S NORMAL AVE 7302 S MORGAN ST 6756 S RACINE AVE 7114 S PAULINA ST 7158 S WINCHESTER AVE 1751 W 69TH ST 6830 S THROOP ST 7545 S HALSTED ST | Owned by City | RS-3 RS-2 RS-3 RS-3 RS-3 RS-3 RS-3 RS-2 RS-2 RS-2 RS-3 RS-3 B1-2 | 17 WEST ENGLEWOOD 17 WEST ENGLEWOOD 17 WEST ENGLEWOOD 17 WEST ENGLEWOOD 17 CHATHAM 17 GREATER GRAND CROSSING 17 ENGLEWOOD 17 WEST ENGLEWOOD | Partially Verified Partially Verified Unverified | | |
| 20-19-323-039-0000 20-19-426-019-0000 20-30-121-048-0000 20-19-422-039-0000 20-20-31-4-010-0000 20-33-112-002-0000 20-28-311-005-0000 20-29-219-036-0000 20-20-307-028-0000 20-30-205-047-0000 20-30-205-047-0000 20-30-205-047-0000 20-313-030-0000 | 7043 S WOLCOTT AVE 7358 S SEELEY AVE 6938 S MARSHFIELD AVE 6827 S THROOP ST 523 W 80TH ST 7600 S NORMAL AVE 7302 S MORGAN ST 6756 S RACINE AVE 7114 S PAULINA ST 7158 S WINCHESTER AVE 1751 W 69TH ST 6830 S THROOP ST | Owned by City - | RS-3 RS-2 RS-3 RS-3 RS-3 RT-4 RS-3 RS-3 RS-2 RS-2 RS-3 RS-3 | 17 WEST ENGLEWOOD 17 WEST ENGLEWOOD 17 WEST ENGLEWOOD 17 WEST ENGLEWOOD 17 CHATHAM 17 GREATER GRAND CROSSING 17 ENGLEWOOD 17 WEST ENGLEWOOD | Partially Verified Partially Verified Unverified Unverified Unverified Partially Verified Unverified Unverified Unverified Unverified Unverified Unverified Unverified Unverified Unverified | | |
| 20-19-323-039-0000 20-19-426-019-0000 20-30-121-048-0000 20-19-422-039-0000 20-20-314-010-0000 20-33-112-002-0000 20-28-311-005-0000 20-29-219-036-0000 20-30-205-047-0000 20-30-205-047-0000 20-30-205-047-0000 20-30-305-0000 20-28-300-012-0000 20-19-420-0000 20-19-436-013-0000 20-19-336-013-0000 20-19-336-013-0000 20-28-414-007-0000 | 7043 S WOLCOTT AVE 7358 S SEELEY AVE 6938 S MARSHIFLED AVE 6827 S THROOP ST 523 W 80TH ST 7600 S NORMAL AVE 7302 S MORGAN ST 6756 S RACINE AVE 7114 S PAULINA ST 7158 S WINCHESTER AVE 1751 W 69TH ST 6830 S THROOP ST 7545 S HALSTED ST 7024 S MARSHIFLED AVE 2025 W 70TH ST 7735 S STEWART AVE | Owned by City | RS-3 RS-2 RS-3 RS-3 RS-3 RS-3 RS-3 RS-2 RS-2 RS-3 RS-3 RS-3 RS-3 RS-3 RS-3 RS-3 RS-3 | 17 WEST ENGLEWOOD 17 WEST ENGLEWOOD 17 WEST ENGLEWOOD 17 WEST ENGLEWOOD 17 CHATHAM 17 GREATER GRAND CROSSING 17 ENGLEWOOD 17 WEST ENGLEWOOD 17 GREATER GRAND CROSSING | Partially Verified Partially Verified Unverified | | |
| 20-19-323-039-0000 20-19-426-019-0000 20-30-121-048-0000 20-19-422-039-0000 20-20-314-010-0000 20-32-31-12-002-0000 20-28-311-005-0000 20-29-219-036-0000 20-30-205-047-0000 20-30-205-047-0000 20-30-205-040-0000 20-19-420-004-0000 20-29-313-030-0000 20-28-300-012-0000 20-19-336-013-0000 20-28-414-007-0000 20-28-414-007-0000 20-28-414-007-0000 20-28-414-007-0000 | 7043 S WOLCOTT AVE 7358 S SEELEY AVE 6938 S MARSHIELD AVE 6827 S THROOP ST 523 W 80TH ST 7600 S NORMAL AVE 7302 S MORGAN ST 6756 S RACINE AVE 7114 S PAULINA ST 7158 S WINCHESTER AVE 1751 W 69TH ST 6830 S THROOP ST 7545 S HALSTED ST 7024 S MARSHFIELD AVE 2025 W 70TH ST 7735 S STEWART AVE 1253 W MARQUETTE RD | Owned by City | RS-3 RS-2 RS-3 RS-3 RS-3 RT-4 RS-3 RS-2 RS-2 RS-2 RS-3 B1-2 RS-3 RS-3 RS-3 RS-3 RS-3 | 17 WEST ENGLEWOOD 17 WEST ENGLEWOOD 17 WEST ENGLEWOOD 17 WEST ENGLEWOOD 17 CHATHAM 17 GREATER GRAND CROSSING 17 ENGLEWOOD 17 WEST ENGLEWOOD 17 ENSLEWOOD 18 WEST ENGLEWOOD 19 WEST ENGLEWOOD 17 WEST ENGLEWOOD 17 WEST ENGLEWOOD 17 WEST ENGLEWOOD 18 WEST ENGLEWOOD 19 WEST ENGLEWOOD 19 GREATER GRAND CROSSING 19 WEST ENGLEWOOD | Partially Verified Partially Verified Unverified Unverified Unverified Unverified Unverified Unverified Unverified Unverified Unverified Unverified Unverified Unverified Unverified Unverified Unverified Unverified Unverified Unverified Unverified Unverified Unverified Unverified Unverified Unverified Unverified Unverified Unverified Unverified Unverified Unverified Unverified Unverified Unverified Unverified Unverified Unverified Unverified Unverified Unverified Unverified Unverified Unverified Unverified Unverified Unverified Unverified Unverified Unverified Unverified Unverified Unverified Unverified Unverified Unverified Unverified Unverified Unverified Unverified Unverified Unverified Unverified Unverified Unverified Unverified Unverified Unverified Unverified Unverified Unverified Unverified Unverified Unverified Unverified Unverified Unverified Unverified Unverified Unverified Unverified Unverified Unverified Unverified Unverified Unverified Unverified Unverified Unverified Unverified Unverified Unverified Unverified Unverified Unverified Unverified Unverified Unverified Unverified Unverified Unverified Unverified Unverified Unverified Unverified Unverified Unverified Unverified Unverified Unverified Unverified Unverified Unverified Unverified Unverified Unverified Unverified Unverified Unverified Unverified Unverified Unverified Unverified Unverified Unverified Unverified Unverified Unverified Unverified Unverified Unverified Unverified Unverified Unverified Unverified Unverified Unverified Unverified Unverified Unverified Unverified Unverified Unverified Unverified Unverified Unverified Unverified Unverified Unverified Unverified Unverified Unverified Unverified Unverified Unverified Unverified Unverified Unverified Unverified Unverified Unverified Unverified Unverified Unverified Unverified Unverified Unverified Unverified Unverified Un | | |
| 20-19-323-039-0000 20-19-426-019-0000 20-30-121-048-0000 20-19-422-039-0000 20-20-314-010-0000 20-33-112-002-0000 20-28-311-005-0000 20-29-219-036-0000 20-20-307-028-0000 20-30-205-047-0000 20-30-205-047-0000 20-19-420-004-0000 20-19-430-0000 20-19-430-029-0000 20-19-430-029-0000 20-19-336-013-0000 20-28-414-007-0000 20-19-336-013-0000 20-20-306-002-0000 20-19-4310-042-0000 | 7043 S WOLCOTT AVE 7358 S SEELEY AVE 6338 S MARSHFIELD AVE 6827 S THROOP ST 523 W 80TH ST 7600 S NORMAL AVE 7302 S MORGAN ST 6756 S RACINE AVE 7114 S PAULINA ST 7158 S WINCHESTER AVE 1751 W 69TH ST 6830 S THROOP ST 7545 S HALSTED ST 7024 S MARSHFIELD AVE 2025 W 70TH ST 7735 S STEWART AVE 1253 W MARQUETTE RD 1842 W 69TH ST | Owned by City | RS-3 RS-2 RS-3 RS-3 RS-3 RS-3 RS-3 RS-2 RS-3 RS-3 RS-3 RS-2 RS-3 RS-2 RS-3 RS-2 RS-3 RS-3 | 17 WEST ENGLEWOOD 17 WEST ENGLEWOOD 17 WEST ENGLEWOOD 17 WEST ENGLEWOOD 17 CHATHAM 17 GREATER GRAND CROSSING 17 ENGLEWOOD 17 WEST ENGLEWOOD | Partially Verified Partially Verified Unverified | | |
| 20-19-323-039-0000 20-19-426-019-0000 20-30-121-048-0000 20-19-422-039-0000 20-20-314-010-0000 20-28-311-005-0000 20-28-311-005-0000 20-29-219-036-0000 20-39-205-047-0000 20-30-200-046-0000 20-19-420-004-0000 20-29-310-0000 20-19-430-029-0000 20-19-336-013-0000 20-28-300-012-0000 20-19-336-013-0000 20-28-300-0000 20-19-410-040-0000 20-28-300-0000 20-19-410-040-0000 20-19-410-040-0000 20-19-410-040-0000 20-19-410-040-0000 20-19-410-040-0000 | 7043 S WOLCOTT AVE 7358 S SEELEY AVE 6938 S MARSHIFLED AVE 6827 S THROOP ST 523 W 80TH ST 7600 S NORMAL AVE 7302 S MORGAN ST 6756 S RACINE AVE 7114 S PAULINA ST 7158 S WINCHESTER AVE 1751 W 69TH ST 6830 S THROOP ST 7545 S HALSTED ST 7024 S MARSHIFLED AVE 2025 W 70TH ST 7735 S STEWART AVE 1253 W MARQUETTE RD 1842 W 69TH ST 6920 S PAULINA ST | Owned by City | RS-3 RS-2 RS-3 RS-3 RS-3 RS-3 RS-2 RS-2 RS-3 RS-3 RS-3 RS-3 RS-2 RS-3 RS-3 RS-3 RS-3 RS-3 RS-3 | 17 WEST ENGLEWOOD 17 WEST ENGLEWOOD 17 WEST ENGLEWOOD 17 WEST ENGLEWOOD 17 CHATHAM 17 GREATER GRAND CROSSING 17 ENGLEWOOD 17 WEST ENGLEWOOD | Partially Verified Partially Verified Unverified | | |
| 20-19-323-039-0000 20-19-426-019-0000 20-30-121-048-0000 20-19-422-039-0000 20-20-314-010-0000 20-33-112-002-0000 20-28-311-005-0000 20-29-219-036-0000 20-20-307-028-0000 20-30-205-047-0000 20-30-205-047-0000 20-19-420-004-0000 20-19-430-0000 20-19-430-029-0000 20-19-430-029-0000 20-19-336-013-0000 20-28-414-007-0000 20-19-336-013-0000 20-20-306-002-0000 20-19-4310-042-0000 | 7043 S WOLCOTT AVE 7358 S SEELEY AVE 6338 S MARSHFIELD AVE 6827 S THROOP ST 523 W 80TH ST 7600 S NORMAL AVE 7302 S MORGAN ST 6756 S RACINE AVE 7114 S PAULINA ST 7158 S WINCHESTER AVE 1751 W 69TH ST 6830 S THROOP ST 7545 S HALSTED ST 7024 S MARSHFIELD AVE 2025 W 70TH ST 7735 S STEWART AVE 1253 W MARQUETTE RD 1842 W 69TH ST | Owned by City | RS-3 RS-2 RS-3 RS-3 RS-3 RS-3 RS-3 RS-2 RS-3 RS-3 RS-3 RS-2 RS-3 RS-2 RS-3 RS-2 RS-3 RS-3 | 17 WEST ENGLEWOOD 17 WEST ENGLEWOOD 17 WEST ENGLEWOOD 17 WEST ENGLEWOOD 17 CHATHAM 17 GREATER GRAND CROSSING 17 ENGLEWOOD 17 WEST ENGLEWOOD | Partially Verified Partially Verified Unverified | | |
| 20-19-323-039-0000 20-19-426-019-0000 20-30-121-048-0000 20-19-422-039-0000 20-20-314-010-0000 20-32-311-002-0000 20-28-311-002-0000 20-29-219-036-0000 20-30-200-046-0000 20-30-200-046-0000 20-19-420-004-0000 20-28-300-012-0000 20-19-430-029-0000 20-19-336-013-0000 20-28-310-0000 20-28-310-0000 20-19-4310-0000 20-28-310-0000 20-19-4310-0000 20-28-310-0000 20-31-0000 20-31-0000 20-31-0000 20-31-0000 20-31-0000 20-31-0000 20-31-0000 20-31-00000 20-31-100000 20-31-112-012-0000 | 7043 S WOLCOTT AVE 7358 S SEELEY AVE 6938 S MARSHFIELD AVE 6938 S MARSHFIELD AVE 6932 S T HROOP ST 7600 S NORMAL AVE 7302 S MORGAN ST 6756 S RACINE AVE 7114 S PAULINA ST 7158 S WINCHESTER AVE 1751 W 697H ST 6830 S THROOP ST 7545 S HALSTED ST 7024 S MARSHFIELD AVE 2025 W 70TH ST 7735 S STEWART AVE 1253 W MARQUETTE RD 1842 W 697H ST 6920 S PAULINA ST | Owned by City | RS-3 RS-2 RS-3 RS-3 RS-3 RS-3 RS-3 RS-2 RS-3 RS-3 RS-3 RS-3 RS-3 RS-3 RS-3 RS-3 | 17 WEST ENGLEWOOD 17 WEST ENGLEWOOD 17 WEST ENGLEWOOD 17 WEST ENGLEWOOD 17 CHATHAM 17 GREATER GRAND CROSSING 17 ENGLEWOOD 17 WEST ENGLEWOOD 17 CHATHAM | Partially Verified Partially Verified Unverified | | |
| 20-19-323-039-0000 20-19-426-019-0000 20-30-121-048-0000 20-19-422-039-0000 20-20-314-010-0000 20-32-311-002-0000 20-28-311-002-0000 20-32-31-005-0000 20-30-205-047-0000 20-30-205-047-0000 20-30-205-047-0000 20-31-3420-004-0000 20-19-431-0000 20-19-431-0000 20-19-431-0000 20-28-310-0000 20-19-431-0000 20-19-431-0000 20-19-431-0000 20-19-431-0000 20-19-431-0000 20-19-431-0000 20-33-3112-012-0000 20-33-3112-012-0000 20-19-4419-002-0000 20-29-415-022-0000 20-19-4410-0000 20-29-415-022-0000 20-19-4410-0000 20-29-415-022-0000 20-19-4420-006-0000 | 7043 S WOLCOTT AVE 7358 S SEELEY AVE 6938 S MARSHFIELD AVE 6938 S MARSHFIELD AVE 6932 S T HROOP ST 7600 S NORMAL AVE 7302 S MORGAN ST 6756 S RACINE AVE 7114 S PAULINA ST 7158 S WINCHESTER AVE 1751 W 697H ST 6830 S THROOP ST 7545 S HALSTED ST 7024 S MARSHFIELD AVE 2025 W 70TH ST 7735 S STEWART AVE 1253 W MARQUETTE RD 1842 W 697H ST 6920 S PAULINA ST 8047 S PARNELL AVE 1823 W 697H ST 614 S HALSTED ST 1743 W 697H ST | Owned by City | RS-3 RS-2 RS-3 RS-3 RS-3 RS-3 RS-2 RS-2 RS-2 RS-3 RS-3 RS-3 RS-3 RS-3 RS-3 RS-3 RS-3 | 17 WEST ENGLEWOOD 17 WEST ENGLEWOOD 17 WEST ENGLEWOOD 17 WEST ENGLEWOOD 17 CHATHAM 17 GREATER GRAND CROSSING 17 ENGLEWOOD 17 WEST ENGLEWOOD 17 CHATHAM 17 WEST ENGLEWOOD 17 AUBURN GRESHAM 17 WEST ENGLEWOOD | Partially Verified Partially Verified Unverified | | |
| 20-19-323-039-0000 20-19-426-019-0000 20-30-121-048-0000 20-19-422-039-0000 20-20-314-010-0000 20-33-112-002-0000 20-28-311-005-0000 20-29-219-036-0000 20-20-307-028-0000 20-30-205-047-0000 20-30-205-047-0000 20-313-030-0000 20-28-300-012-0000 20-19-430-029-0000 20-19-430-0000 20-29-313-0000 20-29-313-0000 20-19-430-0000 20-19-431-0000 20-19-431-0000 20-19-431-0000 20-19-431-010000 20-19-411-010000 20-19-411-010000 20-19-411-010000 20-19-411-010000 20-19-411-010000 20-19-411-010000 20-19-411-010000 20-19-411-010000 20-19-411-002-0000 20-19-411-002-0000 20-19-410-000000 20-19-410-00000 20-19-410-000000 20-19-228-020-00000 20-29-228-020-0000 | 7043 S WOLCOTT AVE 7358 S SEELEY AVE 6938 S MARSHFIELD AVE 6938 S MARSHFIELD AVE 6938 S MARSHFIELD AVE 6938 S MORTH ST 7600 S NORMAL AVE 7302 S MORGAN ST 6756 S RACINE AVE 7114 S PAULINA ST 7158 S WINCHESTER AVE 1751 W 69TH ST 6830 S THROOP ST 7545 S HALSTED ST 7024 S MARSHFIELD AVE 2025 W 70TH ST 7735 S STEWART AVE 1253 W MARQUETTE RD 1842 W 69TH ST 6920 S PAULINA ST 6920 S PAULINA ST 6920 S PAULINA ST 6931 S PARELL AVE 1823 W 69TH ST 7614 S HALSTED ST 7614 S HALSTED ST 7614 S HALSTED ST 7143 W 69TH ST 7143 W 69TH ST | Owned by City | RS-3 RS-2 RS-3 RS-3 RS-3 RS-3 RS-3 RS-2 RS-2 RS-3 B1-2 RS-3 RS-3 RS-3 RS-3 RS-3 RS-3 RS-3 RS-3 | 17 WEST ENGLEWOOD 17 WEST ENGLEWOOD 17 WEST ENGLEWOOD 17 WEST ENGLEWOOD 17 CHATHAM 17 GREATER GRAND CROSSING 17 ENGLEWOOD 17 WEST ENGLEWOOD 17 CHATHAM 17 WEST ENGLEWOOD 17 AUBURN GRESHAM 17 WEST ENGLEWOOD 17 AUBURN GRESHAM 17 WEST ENGLEWOOD 17 ENGLEWOOD 17 ENGLEWOOD 18 WEST ENGLEWOOD 19 WEST ENGLEWOOD 17 AUBURN GRESHAM 17 WEST ENGLEWOOD 17 ENGLEWOOD 18 MEGLEWOOD 19 WEST ENGLEWOOD | Partially Verified Partially Verified Unverified | | |
| 20-19-323-039-0000 20-19-426-019-0000 20-30-121-048-0000 20-19-422-039-0000 20-20-314-010-0000 20-28-311-005-0000 20-28-311-005-0000 20-28-311-005-0000 20-29-219-036-0000 20-30-205-047-0000 20-30-200-046-0000 20-19-420-004-0000 20-19-430-029-0000 20-19-336-013-0000 20-28-300-012-0000 20-19-311-010-0000 20-28-300-012-0000 20-19-411-0000 20-306-002-0000 20-19-411-0000 20-33-112-012-0000 20-39-410-042-0000 20-39-410-042-0000 20-39-410-042-0000 20-39-410-042-0000 20-39-410-042-0000 20-39-410-042-0000 20-39-410-042-0000 20-39-415-022-0000 20-39-415-022-0000 20-39-415-022-0000 20-39-420-006-0000 20-29-228-020-0000 20-29-228-020-0000 20-29-238-011-0000 | 7043 S WOLCOTT AVE 7358 S SEELEY AVE 6938 S MARSHIFLED AVE 6827 S THROOP ST 523 W 80TH ST 7600 S NORMAL AVE 7302 S MORGAN ST 6756 S RACINE AVE 7114 S PAULINA ST 71158 S WINCHESTER AVE 1751 W 69TH ST 6830 S THROOP ST 7545 S HALSTED ST 7024 S MARSHIFLED AVE 2025 W 70TH ST 7735 S STEWART AVE 1253 W MARQUETTE RD 1842 W 69TH ST 6920 S PAULINA ST 8047 S PARNELL AVE 1823 W 69TH ST 7614 S HALSTED ST 1743 W 69TH ST 7614 S HALSTED ST 1743 W 69TH ST 7615 S PEORIA ST 7723 S FIELDING AVE | Owned by City | RS-3 RS-2 RS-3 RS-3 RS-3 RS-3 RS-3 RS-2 RS-2 RS-2 RS-3 B1-2 RS-3 RS-3 RS-3 RS-3 RS-3 RS-3 RS-3 RS-3 | 17 WEST ENGLEWOOD 17 WEST ENGLEWOOD 17 WEST ENGLEWOOD 17 WEST ENGLEWOOD 17 CHATHAM 17 GREATER GRAND CROSSING 17 ENGLEWOOD 17 WEST ENGLEWOOD 17 AUBURN GRESHAM 17 WEST ENGLEWOOD 17 ENGLEWOOD 17 GREATER GRAND CROSSING | Partially Verified Partially Verified Unverified Partially Verified Unverified | | |
| 20-19-323-039-0000 20-19-426-019-0000 20-30-121-048-0000 20-19-422-039-0000 20-20-314-010-0000 20-33-112-002-0000 20-28-311-005-0000 20-29-219-036-0000 20-30-205-047-0000 20-30-205-047-0000 20-30-200-046-0000 20-19-420-004-0000 20-19-430-009-0000 20-19-430-029-0000 20-19-430-029-0000 20-19-431-0000 20-28-311-012-0000 20-19-410-042-0000 20-19-411-002-0000 20-19-411-002-0000 20-19-411-002-0000 20-19-411-002-0000 20-19-411-002-0000 20-19-411-002-0000 20-19-411-002-0000 20-19-411-002-0000 20-19-411-002-0000 20-29-411-002-0000 20-29-218-020-0000 20-29-218-020-0000 20-29-218-020-0000 20-29-218-018-010000 20-29-218-018-010000 20-29-218-018-010000 20-29-218-018-010000 | 7043 S WOLCOTT AVE 7358 S SEELEY AVE 6338 S MARSHFIELD AVE 6827 S THROOP ST 7600 S NORMAL AVE 7302 S MORGAN ST 6756 S RACINE AVE 7114 S PAULINA ST 7158 S WINCHESTER AVE 1751 W 697H ST 6830 S THROOP ST 7545 S HALSTED ST 7024 S MARSHFIELD AVE 2025 W 70TH ST 7735 S STEWART AVE 1253 W MARQUETTE RD 1842 W 697H ST 6920 S PAULINA ST 6920 S PAULINA ST 1743 S S STEWART AVE 1253 W MARQUETTE RD 1842 W 697H ST 6920 S PAULISA ST 6920 S PAULISA ST 7406 S PEORIA ST 7406 S PEORIA ST 7438 W 697H ST 7406 S PEORIA ST 7438 S FIELDING AVE 73314 S PEORIA ST | Owned by City | RS-3 RS-2 RS-3 RS-3 RS-3 RS-3 RS-2 RS-2 RS-2 RS-3 RS-3 RS-3 RS-3 RS-3 RS-3 RS-3 RS-3 | 17 WEST ENGLEWOOD 17 WEST ENGLEWOOD 17 WEST ENGLEWOOD 17 WEST ENGLEWOOD 17 CHATHAM 17 GREATER GRAND CROSSING 17 ENGLEWOOD 17 WEST ENGLEWOOD 17 CHATHAM 17 WEST ENGLEWOOD 17 AUBURN GRESHAM 17 WEST ENGLEWOOD 17 ENGLEWOOD 17 ENGLEWOOD 17 ENGLEWOOD 17 GREATER GRAND CROSSING 17 ENGLEWOOD | Partially Verified Partially Verified Unverified | | |
| 20-19-323-039-0000 20-19-426-019-0000 20-30-121-048-0000 20-19-422-039-0000 20-20-314-010-0000 20-28-311-005-0000 20-28-311-005-0000 20-28-311-005-0000 20-29-219-036-0000 20-30-205-047-0000 20-30-200-046-0000 20-19-420-004-0000 20-19-430-029-0000 20-19-336-013-0000 20-28-300-012-0000 20-19-311-010-0000 20-28-300-012-0000 20-19-411-0000 20-306-002-0000 20-19-411-0000 20-33-112-012-0000 20-39-410-042-0000 20-39-410-042-0000 20-39-410-042-0000 20-39-410-042-0000 20-39-410-042-0000 20-39-410-042-0000 20-39-410-042-0000 20-39-415-022-0000 20-39-415-022-0000 20-39-415-022-0000 20-39-420-006-0000 20-29-228-020-0000 20-29-228-020-0000 20-29-238-011-0000 | 7043 S WOLCOTT AVE 7358 S SEELEY AVE 6938 S MARSHIFLED AVE 6827 S THROOP ST 523 W 80TH ST 7600 S NORMAL AVE 7302 S MORGAN ST 6756 S RACINE AVE 7114 S PAULINA ST 71158 S WINCHESTER AVE 1751 W 69TH ST 6830 S THROOP ST 7545 S HALSTED ST 7024 S MARSHIFLED AVE 2025 W 70TH ST 7735 S STEWART AVE 1253 W MARQUETTE RD 1842 W 69TH ST 6920 S PAULINA ST 8047 S PARNELL AVE 1823 W 69TH ST 7614 S HALSTED ST 1743 W 69TH ST 7614 S HALSTED ST 1743 W 69TH ST 7615 S PEORIA ST 7723 S FIELDING AVE | Owned by City | RS-3 RS-2 RS-3 RS-3 RS-3 RS-3 RS-3 RS-2 RS-2 RS-2 RS-3 B1-2 RS-3 RS-3 RS-3 RS-3 RS-3 RS-3 RS-3 RS-3 | 17 WEST ENGLEWOOD 17 WEST ENGLEWOOD 17 WEST ENGLEWOOD 17 WEST ENGLEWOOD 17 CHATHAM 17 GREATER GRAND CROSSING 17 ENGLEWOOD 17 WEST ENGLEWOOD 17 AUBURN GRESHAM 17 WEST ENGLEWOOD 17 ENGLEWOOD 17 GREATER GRAND CROSSING | Partially Verified Partially Verified Unverified Partially Verified Unverified | | |
| 20-19-323-039-0000 20-19-426-019-0000 20-30-121-048-0000 20-19-422-039-0000 20-20-314-010-0000 20-33-112-002-0000 20-28-311-005-0000 20-28-311-005-0000 20-30-205-047-0000 20-30-205-047-0000 20-30-205-047-0000 20-31-3030-0000 20-19-420-004-0000 20-19-430-029-0000 20-19-430-029-0000 20-19-430-029-0000 20-19-410-020-0000 20-19-410-020-0000 20-19-410-020-0000 20-19-410-020-0000 20-19-410-0000 20-29-3112-012-0000 20-29-318-011-0000 20-29-228-020-0000 20-29-3318-011-0000 20-29-3211-021-0000 20-29-311-021-0000 20-29-311-021-0000 20-29-3130-0000 20-29-3130-0000 20-29-3130-0000 20-29-3130-0000 20-29-3130-0000 20-29-3130-0000 20-29-3130-0000 20-29-3130-0000 20-29-311-023-0000 20-29-311-023-0000 20-29-311-023-0000 | 7043 S WOLCOTT AVE 7358 S SEELEY AVE 6338 S MARSHFIELD AVE 6827 S THROOP ST 523 W 80TH ST 7600 S NORMAL AVE 7302 S MORGAN ST 6756 S RACINE AVE 7314 S PAULINA ST 7158 S WINCHESTER AVE 1714 S PAULINA ST 7158 S WINCHESTER AVE 1751 W 69TH ST 6830 S THROOP ST 7545 S HALSTED ST 7024 S MARSHFIELD AVE 2025 W 70TH ST 7735 S STEWART AVE 1253 W MARQUETTE RD 1842 W 69TH ST 6920 S PAULINA ST 6920 S PAULINA ST 6920 S PAULINA ST 7614 S HALSTED ST 7746 S S FIELDING AVE 7314 S PEORIA ST 7723 S FIELDING AVE 7314 S PEORIA ST 1650 W 71ST ST 6944 S PAULINA ST 66412 S LOOMIS BLVD | Owned by City | RS-3 RS-2 RS-3 RS-3 RS-3 RS-3 RS-2 RS-2 RS-2 RS-3 RS-3 RS-3 RS-3 RS-3 RS-3 RS-3 RS-3 | 17 WEST ENGLEWOOD 17 WEST ENGLEWOOD 17 WEST ENGLEWOOD 17 WEST ENGLEWOOD 17 CHATHAM 17 GREATER GRAND CROSSING 17 ENGLEWOOD 17 WEST ENGLEWOOD 17 CHATHAM 17 WEST ENGLEWOOD 17 CHATHAM 17 WEST ENGLEWOOD 17 GREATER GRAND CROSSING 17 ENGLEWOOD 17 GREATER GRAND CROSSING 17 ENGLEWOOD 17 ENGLEWOOD 17 ENGLEWOOD 17 ENGLEWOOD 17 WEST ENGLEWOOD | Partially Verified Partially Verified Unverified | | |
| 20-19-323-039-0000 20-19-426-019-0000 20-30-121-048-0000 20-19-422-039-0000 20-20-314-010-0000 20-33-112-002-0000 20-28-311-005-0000 20-29-219-036-0000 20-30-205-047-0000 20-30-205-047-0000 20-30-205-047-0000 20-313-030-0000 20-19-431-0000 20-19-431-0000 20-19-431-0000 20-19-431-0000 20-19-431-0000 20-19-431-0000 20-19-431-0000 20-19-431-0000 20-19-431-0000 20-19-411-0000 20-19-411-0000 20-19-411-0000 20-19-411-0000 20-19-411-0000 20-19-411-0000 20-19-411-0000 20-19-411-0000 20-19-411-0000 20-19-411-00000 20-19-411-0000 20-19-411-0000 20-19-411-0000 20-19-411-0000 20-19-411-0000 20-19-411-0000 20-19-411-0000 20-19-411-0000 20-19-411-0000 20-19-411-0000 20-19-411-0000 20-19-411-0000 20-19-411-0000 20-19-411-0000 20-19-411-0000 20-19-411-0000 20-19-411-00000 20-19-411-0000 | 7043 S WOLCOTT AVE 7358 S SEELEY AVE 6938 S MARSHFIELD AVE 6938 S MARSHFIELD AVE 6938 S MARSHFIELD AVE 6938 S MORTH ST 7600 S NORMAL AVE 7302 S MORGAN ST 6756 S RACINE AVE 7114 S PAULINA ST 7158 S WINCHESTER AVE 1751 W 69TH ST 6830 S THROOP ST 7545 S HALSTED ST 7024 S MARSHFIELD AVE 2025 W 70TH ST 7735 S STEWART AVE 1253 W MARQUETTE RD 1842 W 69TH ST 6920 S PAULINA ST 6940 S PAULINA ST 7614 S HALSTED ST 7743 K 69TH ST 77614 S HALSTED ST 77614 S HALSTED ST 77614 S HALSTED ST 77615 S FERDING ST 77615 S FERDING ST 77616 S PEORIA ST 77616 V 69TH ST 77616 S PEORIA ST 77616 S PEORIA ST 1650 W 71ST ST 6944 S PAULINA ST 6942 S PAULINA ST 6612 S LOOMIS BLVD 7028 S MARSHFIELD AVE | Owned by City | RS-3 RS-2 RS-3 RS-3 RS-3 RS-3 RS-2 RS-2 RS-2 RS-3 B1-2 RS-3 RS-3 RS-3 RS-3 RS-3 RS-3 RS-3 RS-3 | 17 WEST ENGLEWOOD 17 WEST ENGLEWOOD 17 WEST ENGLEWOOD 17 WEST ENGLEWOOD 17 CHATHAM 17 GREATER GRAND CROSSING 17 ENGLEWOOD 17 WEST ENGLEWOOD 17 CHATHAM 17 WEST ENGLEWOOD 17 GREATER GRAND CROSSING 17 WEST ENGLEWOOD 17 GREATER GRAND CROSSING 17 WEST ENGLEWOOD 17 GREATER GRAND CROSSING 17 ENGLEWOOD 17 WEST ENGLEWOOD | Partially Verified Partially Verified Unverified | | |
| 20-19-323-039-0000 20-19-426-019-0000 20-30-121-048-0000 20-19-422-039-0000 20-20-314-010-0000 20-28-311-005-0000 20-28-311-005-0000 20-28-311-005-0000 20-29-219-036-0000 20-30-200-046-0000 20-30-200-046-0000 20-19-420-004-0000 20-19-430-031-0000 20-19-430-039-0000 20-19-430-039-0000 20-19-430-039-0000 20-19-430-039-0000 20-19-431-030-0000 20-33-112-012-0000 20-33-112-012-0000 20-39-410-0000 20-39-410-0000 20-39-410-0000 20-39-410-0000 20-39-410-0000 20-39-411-012-0000 20-39-411-012-0000 20-39-411-012-0000 20-39-411-012-0000 20-39-411-012-0000 20-39-411-012-0000 20-29-411-012-0000 20-29-411-012-0000 20-29-411-012-0000 20-29-411-012-0000 20-29-411-012-0000 20-29-411-012-0000 20-29-411-012-0000 20-29-411-012-0000 20-29-411-012-0000 20-29-411-012-0000 20-29-411-012-0000 20-29-411-012-0000 20-29-411-012-0000 20-29-430-031-0000 20-29-430-031-0000 20-29-430-031-0000 | 7043 S WOLCOTT AVE 7358 S SEELEY AVE 6938 S MARSHEIELD AVE 6827 S THROOP ST 523 W 80TH ST 7600 S NORMAL AVE 7302 S MORGAN ST 6756 S RACINE AVE 7114 S PAULINA ST 7158 S WINCHESTER AVE 1751 W 69TH ST 6830 S THROOP ST 7545 S HALSTED ST 7024 S MARSHFIELD AVE 2025 W 70TH ST 7735 S STEWART AVE 1253 W MARQUETTE RD 1842 W 69TH ST 6920 S PAULINA ST 8047 S PARNELL AVE 1233 W 69TH ST 7614 S HALSTED ST 7723 S FIELDING AVE 7314 S PEORIA ST 7723 S FIELDING AVE 7314 S PEORIA ST 1650 W 715T ST 6944 S PAULINA ST 6944 S PAULINA ST 6954 S PAULINA ST 6964 S PAULINA ST 6975 S FIELDING AVE 7314 S PEORIA ST 6976 S PAULINA ST 6976 S PAULINA ST 6977 S S STEWART AVE 7777 S S STEWART S S 6977 S S STEWART S S 6978 | Owned by City | RS-3 RS-3 RS-3 RS-3 RS-3 RS-3 RS-3 RS-2 RS-2 RS-2 RS-3 B1-2 RS-3 RS-3 RS-3 RS-3 RS-3 RS-3 RS-3 RS-3 | 17 WEST ENGLEWOOD 17 WEST ENGLEWOOD 17 WEST ENGLEWOOD 17 WEST ENGLEWOOD 17 CHATHAM 17 GREATER GRAND CROSSING 17 ENGLEWOOD 17 WEST ENGLEWOOD 17 GREATER GRAND CROSSING 17 WEST ENGLEWOOD 17 GREATER GRAND CROSSING 17 ENGLEWOOD 17 GREATER GRAND CROSSING 17 ENGLEWOOD 17 WEST ENGLEWOOD 17 GREATER GRAND CROSSING | Partially Verified Partially Verified Unverified Partially Verified Partially Verified Unverified | | |
| 20-19-323-039-0000 20-19-426-019-0000 20-30-121-048-0000 20-19-422-039-0000 20-20-314-010-0000 20-33-112-002-0000 20-28-311-005-0000 20-28-311-005-0000 20-30-205-047-0000 20-30-205-047-0000 20-30-205-047-0000 20-31-3030-0000 20-19-420-004-0000 20-19-430-029-0000 20-19-430-029-0000 20-19-430-029-0000 20-19-410-020-0000 20-19-410-020-0000 20-19-410-020-0000 20-19-410-020-0000 20-29-3112-012-0000 20-29-3118-011-0000 20-29-228-020-0000 20-29-3118-011-0000 20-29-228-020-0000 20-19-430-038-0000 20-19-431-038-0000 20-19-431-038-0000 20-19-431-038-0000 20-19-431-038-0000 20-19-431-038-0000 20-19-431-038-0000 20-19-431-038-0000 20-19-431-038-0000 20-19-431-038-0000 20-19-431-038-0000 20-19-431-038-0000 20-19-431-038-0000 20-19-431-038-0000 20-19-431-038-0000 20-19-431-038-0000 20-19-431-038-0000 20-19-431-038-0000 20-19-431-038-0000 20-19-431-038-0000 20-19-431-038-0000 20-19-431-038-0000 20-19-431-038-0000 20-28-320-010-0000 20-28-320-010-0000 | 7043 S WOLCOTT AVE 7358 S SEELEY AVE 6338 S MARSHFIELD AVE 6827 S THROOP ST 7600 S NORMAL AVE 7302 S MORGAN ST 6756 S RACINE AVE 7314 S PAULINA ST 7158 S WINCHESTER AVE 7151 W 69TH ST 6830 S THROOP ST 7545 S HALSTED ST 7024 S MARSHFIELD AVE 2025 W 70TH ST 7735 S STEWART AVE 1253 W MARQUETTE RD 1842 W 69TH ST 6920 S PAULINA ST 6920 S PAULINA ST 7735 S STEWART AVE 1823 W 69TH ST 7614 S HALSTED ST 7614 S HALSTED ST 7614 S HALSTED ST 7614 S PORIA ST 7615 S PEORIA ST 7723 S FIELDING AVE 1823 W 69TH ST 7616 S PEORIA ST 1650 W 71ST ST 6644 S PAULINA ST 6812 S LOOMIS BLVD 7028 S MARSHFIELD AVE 7038 S MARSHFIELD AVE 7038 S MARSHFIELD AVE 7038 S MARSHFIELD AVE 7038 S STEWART AVE | Owned by City | RS-3 RS-2 RS-3 RS-3 RS-3 RS-3 RS-2 RS-2 RS-2 RS-3 RS-3 RS-3 RS-3 RS-3 RS-3 RS-3 RS-3 | 17 WEST ENGLEWOOD 17 WEST ENGLEWOOD 17 WEST ENGLEWOOD 17 WEST ENGLEWOOD 17 CHATHAM 17 GREATER GRAND CROSSING 17 ENGLEWOOD 17 WEST ENGLEWOOD 17 CHATHAM 17 WEST ENGLEWOOD 17 CHATHAM 17 WEST ENGLEWOOD 17 GREATER GRAND CROSSING 17 ENGLEWOOD 17 ENGLEWOOD 17 ENGLEWOOD 17 WEST ENGLEWOOD 17 GREATER GRAND CROSSING 17 WEST ENGLEWOOD 17 WEST ENGLEWOOD 17 WEST ENGLEWOOD | Partially Verified Partially Verified Unverified | | |
| 20-19-323-039-0000 20-19-426-019-0000 20-30-121-048-0000 20-19-422-039-0000 20-20-314-010-0000 20-331-112-002-0000 20-28-311-005-0000 20-28-311-005-0000 20-30-205-047-0000 20-30-205-047-0000 20-30-200-046-0000 20-19-420-004-0000 20-19-430-031-0000 20-19-430-039-0000 20-19-430-039-0000 20-19-430-039-0000 20-19-430-039-0000 20-19-431-032-0000 20-33-112-012-0000 20-33-112-012-0000 20-19-421-0000 20-19-430-038-0000 20-29-431-032-0000 20-29-431-032-0000 20-29-431-032-0000 20-29-431-032-0000 20-29-431-032-0000 20-29-431-032-0000 20-29-431-032-0000 20-29-431-032-0000 20-29-431-032-0000 20-29-431-033-0000 20-19-431-033-0000 20-19-431-033-0000 20-19-431-033-0000 20-19-431-033-0000 20-29-431-033-0000 20-29-430-033-0000 20-29-430-033-0000 20-29-430-031-0000 | 7043 S WOLCOTT AVE 7358 S SEELEY AVE 6938 S MARSHEIELD AVE 6827 S THROOP ST 523 W 80TH ST 7600 S NORMAL AVE 7302 S MORGAN ST 6756 S RACINE AVE 7114 S PAULINA ST 7158 S WINCHESTER AVE 1751 W 69TH ST 6830 S THROOP ST 7545 S HALSTED ST 7024 S MARSHFIELD AVE 2025 W 70TH ST 7735 S STEWART AVE 1253 W MARQUETTE RD 1842 W 69TH ST 6920 S PAULINA ST 8047 S PARNELL AVE 1233 W 69TH ST 7614 S HALSTED ST 7723 S FIELDING AVE 7314 S PEORIA ST 7723 S FIELDING AVE 7314 S PEORIA ST 1650 W 715T ST 6944 S PAULINA ST 6944 S PAULINA ST 6954 S PAULINA ST 6964 S PAULINA ST 6975 S FIELDING AVE 7314 S PEORIA ST 6976 S PAULINA ST 6976 S PAULINA ST 6977 S S STEWART AVE 7777 S S STEWART S S 6977 S S STEWART S S 6978 | Owned by City | RS-3 RS-3 RS-3 RS-3 RS-3 RS-3 RS-3 RS-2 RS-2 RS-2 RS-3 B1-2 RS-3 RS-3 RS-3 RS-3 RS-3 RS-3 RS-3 RS-3 | 17 WEST ENGLEWOOD 17 WEST ENGLEWOOD 17 WEST ENGLEWOOD 17 WEST ENGLEWOOD 17 CHATHAM 17 GREATER GRAND CROSSING 17 ENGLEWOOD 17 WEST ENGLEWOOD 17 GREATER GRAND CROSSING 17 WEST ENGLEWOOD 17 GREATER GRAND CROSSING 17 ENGLEWOOD 17 GREATER GRAND CROSSING 17 ENGLEWOOD 17 WEST ENGLEWOOD 17 GREATER GRAND CROSSING | Partially Verified Partially Verified Unverified Partially Verified Partially Verified Unverified | | |
| 20-19-323-039-0000 20-19-426-019-0000 20-30-121-048-0000 20-19-422-039-0000 20-20-314-010-0000 20-28-311-002-0000 20-28-311-002-0000 20-28-311-005-0000 20-30-205-047-0000 20-30-205-047-0000 20-30-205-047-0000 20-31-3030-0000 20-19-420-004-0000 20-19-430-029-0000 20-19-430-029-0000 20-19-430-029-0000 20-19-431-025-0000 20-19-410-020-0000 20-19-410-020-0000 20-19-410-020-0000 20-19-410-020-0000 20-29-3118-011-0000 20-29-228-020-0000 20-29-3118-011-0000 20-29-311-023-0000 20-19-430-038-0000 20-19-430-038-0000 20-19-431-038-0000 20-19-431-031-0000 20-29-311-023-0000 20-19-430-038-0000 20-19-430-038-0000 20-19-430-038-0000 20-19-430-038-0000 20-19-430-038-0000 20-19-430-038-0000 20-19-430-038-0000 20-19-430-038-0000 20-19-430-038-0000 20-19-430-038-0000 20-19-430-038-0000 20-19-430-038-0000 20-19-430-038-0000 20-19-430-038-0000 20-19-430-038-0000 20-19-430-038-0000 20-19-430-038-0000 20-19-430-038-0000 20-19-430-038-0000 20-19-430-038-0000 20-19-430-038-0000 20-19-430-038-0000 20-19-430-038-0000 20-19-336-041-0000 20-19-326-003-0000 | 7043 S WOLCOTT AVE 7358 S SEELEY AVE 6338 S MARSHFIELD AVE 6827 S THROOP ST 7600 S NORMAL AVE 7302 S MORGAN ST 6756 S RACINE AVE 7314 S PAULINA ST 7158 S WINCHESTER AVE 7151 W 69TH ST 6830 S THROOP ST 7545 S HALSTED ST 7024 S MARSHFIELD AVE 2025 W 70TH ST 7735 S STEWART AVE 1253 W MARQUETTE RD 1842 W 69TH ST 6920 S PAULINA ST 6920 S PAULINA ST 7735 S STEWART AVE 1823 W 69TH ST 7614 S HALSTED ST 7614 S HALSTED ST 7614 S HALSTED ST 7614 S PORIAL ST 7614 S PORIAL ST 7614 S PAULINA ST 6920 S PAULINA ST 6920 S PAULINA ST 6920 S PAULINA ST 6931 S PEORIA ST 7614 S HALSTED ST 7723 S FIELDING AVE 7723 S FIELDING AVE 7723 S STEWART AVE 7035 S HERMITAGE AVE 7002 S MARSHFIELD AVE 7708 S STEWART AVE | Owned by City | RS-3 RS-3 RS-3 RS-3 RS-3 RS-3 RS-3 RS-2 RS-2 RS-2 RS-3 RS-3 RS-3 RS-3 RS-3 RS-3 RS-3 RS-3 | 17 WEST ENGLEWOOD 17 WEST ENGLEWOOD 17 WEST ENGLEWOOD 17 WEST ENGLEWOOD 17 CHATHAM 17 GREATER GRAND CROSSING 17 ENGLEWOOD 17 WEST ENGLEWOOD 17 CHATHAM 17 WEST ENGLEWOOD 17 GREATER GRAND CROSSING 17 ENGLEWOOD 17 WEST ENGLEWOOD | Partially Verified Partially Verified Unverified | | |
| 20-19-323-039-0000 20-19-426-019-0000 20-19-426-019-0000 20-33-112-002-0000 20-20-314-010-0000 20-23-3112-002-0000 20-28-311-005-0000 20-28-311-005-0000 20-39-2019-036-0000 20-39-200-046-0000 20-39-200-046-0000 20-19-420-004-0000 20-19-420-004-0000 20-19-430-029-0000 20-19-430-029-0000 20-19-430-029-0000 20-19-410-042-0000 20-19-410-042-0000 20-19-410-0000 20-19-410-0000 20-19-410-0000 20-19-410-0000 20-19-410-0000 20-19-410-0000 20-19-410-0000 20-19-410-0000 20-19-410-0000 20-19-410-0000 20-19-410-0000 20-19-410-0000 20-29-221-0000 20-19-421-00000 20-19-421-00000 20-19-421-00000 20-19-421-00000 20-19-421-00000 20-19-421-00000 20-19-421-00000 20-19-421-000000 20-19-421-000000 20-19-421-00000000 20-19-421-000000 20-19-421-000000 20-19-421-000000 20-19-421-000000 20-19-421-000000 20-19-421-000000 20-19-336-001-00000 20-19-336-001-00000 20-19-336-001-00000 20-19-336-001-00000 20-19-336-001-00000 | 7043 S WOLCOTT AVE 7358 S SEELEY AVE 6938 S MARSHFIELD AVE 6938 S MARSHFIELD AVE 6827 S THROOP ST 523 W 80TH ST 7600 S NORMAL AVE 7302 S MORGAN ST 6756 S RACINE AVE 7114 S PAULINA ST 7158 S WINCHESTER AVE 1751 W 69TH ST 7658 S HALSTED ST 7024 S MARSHFIELD AVE 2025 W 70TH ST 7735 S STEWART AVE 1253 W MARQUETTE RD 1842 W 69TH ST 6920 S PAULINA ST 8047 S PARNELL AVE 1823 W 69TH ST 7614 S HALSTED ST 7735 S FIELDING AVE 7735 S FIELDING AVE 1863 S STEWART AVE 1873 S FIELDING AVE 1863 S FIELDING ST 7735 S FIELDING AVE 7740 S PEORIA ST 7735 S FIELDING AVE 7708 S FIENDING ST 7735 S FIELDING ST 7735 S FIENDING ST 7736 S FIEWART AVE 7736 S S TEWART AVE 7736 S S FIEWART AVE 7736 S S FIEWART AVE 7736 S S FIEWART AVE 7736 S FIENDING ST 2012 W 70TH PL 2118 W 69TH PL 1715 W 69TH ST | Owned by City | RS-3 RS-3 RS-3 RS-3 RS-3 RS-3 RS-3 RS-2 RS-2 RS-2 RS-2 RS-3 B1-2 RS-3 RS-3 RS-3 RS-3 RS-3 RS-3 RS-3 RS-3 | 17 WEST ENGLEWOOD 17 WEST ENGLEWOOD 17 WEST ENGLEWOOD 17 WEST ENGLEWOOD 17 CHATHAM 17 GREATER GRAND CROSSING 17 ENGLEWOOD 17 WEST ENGLEWOOD 17 CHATHAM 17 WEST ENGLEWOOD 17 GREATER GRAND CROSSING 17 ENGLEWOOD 17 ENGLEWOOD 17 ENGLEWOOD 17 WEST ENGLEWOOD | Partially Verified Partially Verified Unverified | | |
| 20-19-323-039-0000 20-19-426-019-0000 20-19-426-019-0000 20-30-121-048-0000 20-19-422-039-0000 20-20-314-010-0000 20-331-112-002-0000 20-28-311-005-0000 20-29-219-036-0000 20-30-205-047-0000 20-30-205-047-0000 20-30-205-047-0000 20-313-030-0000 20-19-430-0012-0000 20-19-430-029-0000 20-19-430-029-0000 20-19-431-030-0000 20-38-414-007-0000 20-19-421-0000 20-19-421-0000 20-19-421-0000 20-29-415-022-0000 20-19-421-0000 20-29-218-0000 20-29-218-0000 20-29-218-0000 20-29-415-0000 20-29-415-0000 20-29-415-00000 20-29-415-0000 20-29-415-0000 20-29-415-0000 20-29-415-0000 20-29-415-0000 20-29-311-03-0000 20-29-311-03-0000 20-29-311-03-0000 20-29-311-03-0000 20-29-311-03-0000 20-29-311-03-0000 20-29-311-03-0000 20-19-430-031-0000 20-29-336-041-0000 20-29-336-041-0000 20-19-426-026-0000 20-19-326-003-0000 20-19-326-003-0000 20-19-421-004-0000 20-19-321-0000 | 7043 S WOLCOTT AVE 7358 S SEELEY AVE 6338 S MARSHFIELD AVE 6827 S THROOP ST 7600 S NORMAL AVE 7302 S MORGAN ST 6756 S RACINE AVE 7114 S PAULINA ST 7158 S WINCHESTER AVE 1751 W 69TH ST 6830 S THROOP ST 7754 S HALSTED ST 7024 S MARSHFIELD AVE 2025 W 70TH ST 7735 S STEWART AVE 1253 W MARQUETTE RD 1842 W 69TH ST 6920 S PAULINA ST 8047 S PARNELL AVE 1823 W 69TH ST 7406 S PEORIA ST 1743 W 69TH ST 1743 S PEORIA ST 1650 W 715T ST 6812 S LOOMIS BLVD 7028 S MARSHFIELD NC 7723 S FIELDING AVE 7314 S PEORIA ST 1650 W 715T ST 6812 S LOOMIS BLVD 7028 S MARSHFIELD AVE 7039 S HERMITAGE AVE 7039 S HERMITAGE AVE 7039 S HERMITAGE AVE 7039 S HERMITAGE AVE 7032 S HONORE ST 2012 W 70TH PL 2118 W 69TH ST 1214 W 69TH ST 1214 W 69TH ST | Owned by City | RS-3 RS-3 RS-3 RS-3 RS-3 RS-3 RS-3 RS-2 RS-2 RS-2 RS-2 RS-3 RS-3 RS-3 RS-3 RS-3 RS-3 RS-3 RS-3 | 17 WEST ENGLEWOOD 17 WEST ENGLEWOOD 17 WEST ENGLEWOOD 17 WEST ENGLEWOOD 17 CHATHAM 17 GREATER GRAND CROSSING 17 ENGLEWOOD 17 WEST ENGLEWOOD 17 CHATHAM 17 WEST ENGLEWOOD 17 GREATER GRAND CROSSING 17 ENGLEWOOD 17 GREATER GRAND CROSSING 17 WEST ENGLEWOOD | Partially Verified Partially Verified Unverified | | |
| 20-19-323-039-0000 20-19-426-019-0000 20-30-121-048-0000 20-19-422-039-0000 20-20-314-010-0000 20-28-311-002-0000 20-28-311-002-0000 20-28-311-005-0000 20-29-219-036-0000 20-30-200-046-0000 20-30-200-046-0000 20-19-420-004-0000 20-19-430-029-0000 20-19-430-029-0000 20-19-430-029-0000 20-19-431-022-0000 20-19-431-022-0000 20-19-431-022-0000 20-19-431-022-0000 20-19-431-031-0000 20-29-318-011-0000 20-29-318-011-0000 20-29-311-023-0000 20-19-430-038-0000 20-19-430-038-0000 20-19-430-038-0000 20-19-430-038-0000 20-19-430-038-0000 20-19-430-038-0000 20-19-430-038-0000 20-19-430-038-0000 20-19-430-038-0000 20-19-430-038-0000 20-19-430-038-0000 20-19-430-038-0000 20-19-430-038-0000 20-19-430-038-0000 20-19-430-038-0000 20-19-430-038-0000 20-19-430-038-0000 20-19-431-0000 20-19-431-0000 20-19-431-0000 20-19-432-040-0000 20-19-432-040-0000 20-19-432-040-0000 20-19-432-040-0000 20-19-326-003-0000 20-19-432-105-0000 20-30-214-036-0000 | 7043 S WOLCOTT AVE 7358 S SEELEY AVE 6338 S MARSHFIELD AVE 6827 S THROOP ST 523 W 80TH ST 7600 S NORMAL AVE 7302 S MORGAN ST 6756 S RACINE AVE 7114 S PAULINA ST 7158 S WINCHESTER AVE 7151 W 69TH ST 6830 S THROOP ST 7545 S HALSTED ST 7024 S MARSHFIELD AVE 2025 W 70TH ST 7735 S STEWART AVE 1253 W MARQUETTE RD 1842 W 69TH ST 6920 S PAULINA ST 6920 S PAULINA ST 7614 S HALSTED ST 7614 S PEORIA ST 1650 W 71ST ST 6944 S PAULINA ST 6612 S LOOMIS BLVD 7028 S MARSHFIELD AVE 7708 S STEWART AVE 7002 S HONORE ST 2012 W 70TH PL 2118 W 69TH PL 1715 W 69TH PL 1715 W 69TH ST 1241 W 74TH ST 7230 S MARSHFIELD AVE | Owned by City | RS-3 RS-3 RS-3 RS-3 RS-3 RS-3 RS-3 RS-2 RS-2 RS-2 RS-3 RS-3 RS-3 RS-3 RS-3 RS-3 RS-3 RS-3 | 17 WEST ENGLEWOOD 17 WEST ENGLEWOOD 17 WEST ENGLEWOOD 17 WEST ENGLEWOOD 17 CHATHAM 17 GREATER GRAND CROSSING 17 ENGLEWOOD 17 WEST ENGLEWOOD 17 CHATHAM 17 WEST ENGLEWOOD 17 GREATER GRAND CROSSING 17 ENGLEWOOD 17 WEST ENGLEWOOD | Partially Verified Partially Verified Unverified | | |
| 20-19-323-039-0000 20-19-426-019-0000 20-19-426-019-0000 20-30-121-048-0000 20-19-422-039-0000 20-20-314-010-0000 20-331-112-002-0000 20-28-311-005-0000 20-29-219-036-0000 20-30-205-047-0000 20-30-205-047-0000 20-30-205-047-0000 20-313-030-0000 20-19-430-0012-0000 20-19-430-029-0000 20-19-430-029-0000 20-19-431-030-0000 20-38-414-007-0000 20-19-421-0000 20-19-421-0000 20-19-421-0000 20-29-415-022-0000 20-19-421-0000 20-29-218-0000 20-29-218-0000 20-29-218-0000 20-29-415-0000 20-29-415-0000 20-29-415-00000 20-29-415-0000 20-29-415-0000 20-29-415-0000 20-29-415-0000 20-29-415-0000 20-29-311-03-0000 20-29-311-03-0000 20-29-311-03-0000 20-29-311-03-0000 20-29-311-03-0000 20-29-311-03-0000 20-29-311-03-0000 20-19-430-031-0000 20-29-336-041-0000 20-29-336-041-0000 20-19-426-026-0000 20-19-326-003-0000 20-19-326-003-0000 20-19-421-004-0000 20-19-321-0000 | 7043 S WOLCOTT AVE 7358 S SEELEY AVE 6338 S MARSHFIELD AVE 6827 S THROOP ST 7600 S NORMAL AVE 7302 S MORGAN ST 6756 S RACINE AVE 7114 S PAULINA ST 7158 S WINCHESTER AVE 1751 W 69TH ST 6830 S THROOP ST 7754 S HALSTED ST 7024 S MARSHFIELD AVE 2025 W 70TH ST 7735 S STEWART AVE 1253 W MARQUETTE RD 1842 W 69TH ST 6920 S PAULINA ST 8047 S PARNELL AVE 1823 W 69TH ST 7406 S PEORIA ST 1743 W 69TH ST 1743 S PEORIA ST 1650 W 715T ST 6812 S LOOMIS BLVD 7028 S MARSHFIELD NC 7723 S FIELDING AVE 7314 S PEORIA ST 1650 W 715T ST 6812 S LOOMIS BLVD 7028 S MARSHFIELD AVE 7039 S HERMITAGE AVE 7039 S HERMITAGE AVE 7039 S HERMITAGE AVE 7039 S HERMITAGE AVE 7032 S HONORE ST 2012 W 70TH PL 2118 W 69TH ST 1214 W 69TH ST 1214 W 69TH ST | Owned by City | RS-3 RS-3 RS-3 RS-3 RS-3 RS-3 RS-3 RS-2 RS-2 RS-2 RS-2 RS-3 RS-3 RS-3 RS-3 RS-3 RS-3 RS-3 RS-3 | 17 WEST ENGLEWOOD 17 WEST ENGLEWOOD 17 WEST ENGLEWOOD 17 WEST ENGLEWOOD 17 CHATHAM 17 GREATER GRAND CROSSING 17 ENGLEWOOD 17 WEST ENGLEWOOD 17 CHATHAM 17 WEST ENGLEWOOD 17 GREATER GRAND CROSSING 17 ENGLEWOOD 17 GREATER GRAND CROSSING 17 WEST ENGLEWOOD | Partially Verified Partially Verified Unverified | | |
| 20-19-323-039-0000 20-19-426-019-0000 20-31-01-048-0000 20-19-422-039-0000 20-20-314-010-0000 20-331-112-002-0000 20-28-311-005-0000 20-28-311-005-0000 20-29-219-036-0000 20-30-205-047-0000 20-30-205-047-0000 20-313-030-0000 20-19-420-004-0000 20-19-430-029-0000 20-19-336-013-0000 20-28-300-012-0000 20-19-410-0000 20-29-313-010-0000 20-313-112-012-0000 20-313-112-012-0000 20-313-112-012-0000 20-31-013-013-01000 20-31-013-010000 20-31-013-010000 20-31-013-010000 20-31-013-010000 20-31-013-010000 20-31-013-010000 20-31-013-010000 20-31-013-010000 20-31-013-010000 20-31-013-010000 20-31-013-010000 20-31-013-010000 20-31-013-010000 20-31-013-010000 20-31-013-010000 20-31-013-010000 20-31-013-010000 20-31-013-010000 20-31-013-010000 20-31-013-010000 20-31-013-010000 20-31-013-010000 20-31-013-010000 20-31-013-010000 20-31-013-010000 20-31-013-010000 20-31-010000 20-31-010000 20-31-010000 | 7043 S WOLCOTT AVE 7358 S SEELEY AVE 6938 S MARSHFIELD AVE 6938 S MARSHFIELD AVE 6938 S MARSHFIELD AVE 6938 S MARSHFIELD AVE 6827 S THROOP ST 523 W 80TH ST 7600 S NORMAL AVE 7302 S MORGAN ST 6756 S RACINE AVE 7114 S PAULINA ST 7158 S WINCHESTER AVE 1751 W 69TH ST 7645 S HALSTED ST 7024 S MARSHFIELD AVE 2025 W 70TH ST 7735 S STEWART AVE 1253 W MARQUETTE RD 1842 W 69TH ST 6920 S PAULINA ST 8047 S PARNELL AVE 1823 W 69TH ST 7614 S HALSTED ST 7735 S FIELDING AVE 7314 S PEORIA ST 7735 S FIELDING AVE 7314 S PEORIA ST 7735 S FIELDING AVE 7314 S PEORIA ST 6944 S PAULINA ST 6944 S PAULINA ST 6944 S PAULINA ST 6945 S FIEWART AVE 7708 S STEWART AVE 7708 S STEWART AVE 7708 S STEWART AVE 7708 S STEWART AVE 7709 S HERMITAGE AVE 7709 S HERMITAGE AVE 7709 S HERMITAGE AVE 7709 S HERMITAGE AVE 7709 S MARSHFIELD AVE 7708 S MARSHFIELD AVE 7709 S MARSHFIELD AVE | Owned by City | RS-3 RS-3 RS-3 RS-3 RS-3 RS-3 RS-3 RS-2 RS-2 RS-2 RS-3 B1-2 RS-3 RS-3 RS-3 RS-3 RS-3 RS-3 RS-3 RS-3 | 17 WEST ENGLEWOOD 17 WEST ENGLEWOOD 17 WEST ENGLEWOOD 17 WEST ENGLEWOOD 17 CHATHAM 17 GREATER GRAND CROSSING 17 ENGLEWOOD 17 WEST ENGLEWOOD 18 WEST ENGLEWOOD 19 WEST ENGLEWOOD 17 WEST ENGLEWOOD 17 WEST ENGLEWOOD 17 WEST ENGLEWOOD 18 WEST ENGLEWOOD 17 WEST ENGLEWOOD 17 WEST ENGLEWOOD 17 WEST ENGLEWOOD 18 WEST ENGLEWOOD 19 WEST ENGLEWOOD 17 WEST ENGLEWOOD 17 WEST ENGLEWOOD 18 WEST ENGLEWOOD 19 WEST ENGLEWOOD 17 WEST ENGLEWOOD 17 WEST ENGLEWOOD 17 WEST ENGLEWOOD 18 WEST ENGLEWOOD 19 WEST ENGLEWOOD 19 WEST ENGLEWOOD 17 WEST ENGLEWOOD | Partially Verified Partially Verified Unverified | | |
| 20-19-323-039-0000 20-19-426-019-0000 20-31-01-048-0000 20-19-422-039-0000 20-20-314-010-0000 20-28-311-005-0000 20-28-311-005-0000 20-28-311-005-0000 20-28-310-0000 20-30-205-047-0000 20-30-205-047-0000 20-313-030-0000 20-313-030-0000 20-28-310-0000 20-19-420-004-0000 20-19-430-029-0000 20-19-430-029-0000 20-19-430-0000 20-19-430-0000 20-28-310-0000 20-33-3112-012-0000 20-31-312-012-0000 20-31-310-0000 20-31-310-0000 20-31-310-0000 20-31-3112-012-0000 20-31-310-0000 20-31-326-0000 20-32-320-0000 20-32-320-0000 20-32-320-0000 20-32-320-0000 20-31-336-0000 20-31-336-0000 20-31-326-0000 20-31-326-0000 20-31-326-0000 20-31-326-0000 20-31-326-0000 20-31-326-0000 20-31-326-0000 20-31-326-0000 20-31-326-0000 20-31-326-0000 20-31-326-0000 20-31-326-0000 20-31-326-0000 20-31-326-0000 20-31-326-0000 20-31-326-0000 20-31-326-00000 20-31-326-0000 20-31-326-0000 20-31-326-0000 20-31-326-0000 20-31-326-0000 20-31-326-0000 20-31-326-0000 20-31-326-0000 20-31-326-0000 20-31-326-0000 20-31-326-0000 20-31-326-0000 20-31-326-0000 20-31-326-0000 20-31-326-0000 20-31-326-0000 20-31-326-0000 20-31-326-0000 20-31-326-0000 20-31-326-0000 20-31-326-0000 20-31-326-0000 20-31-326-0000 20-31-326-0000 20-31-326-0000 20-31-326-0000 20-31-326-0000 20-31-326-0000 20-31-326-0000 20-31-326-0000 20-31-326-0000 20-31-326-0000 20-31-326-0000 20-31-326-00000 20-31-326-0000 20-31-326-0000 20-31-326-0000 20-31-326-0000 20-31-326-0000 20-31-326-0000 20-31-326-0000 20-31-326-0000 20-31-326-0000 20-31-326-0000 20-31-326-0000 20-31-326-0000 20-31-326-0000 20-31-326-0000 20-31-326-0000 20-31-326-0000 20-31-326-00000 | 7043 S WOLCOTT AVE 7358 S SEELEY AVE 6938 S MARSHFIELD AVE 6938 S MARSHFIELD AVE 6938 S MARSHFIELD AVE 6938 S MORTH ST 7600 S NORMAL AVE 7302 S MORGAN ST 6756 S RACINE AVE 7114 S PAULINA ST 7158 S WINCHESTER AVE 1751 W 69TH ST 7545 S HALSTED ST 7024 S MARSHFIELD AVE 2025 W 70TH ST 7735 S STEWART AVE 1253 W MARQUETTE RD 1842 W 69TH ST 6920 S PAULINA ST 8047 S PARNELL AVE 1823 W 69TH ST 7614 S HALSTED ST 7735 S FIELDING AVE 7314 S POENIA ST 7614 S HALSTED ST 7735 S FIELDING AVE 7314 S PEORIA ST 7735 S FIELDING AVE 7314 S PEORIA ST 7735 S FIELDING AVE 7314 S PEORIA ST 7735 S HERMITAGE 812 S LOOMIS BLVD 7002 S MARSHFIELD AVE 7708 S STEWART AVE 7708 S STEWART AVE 7709 S HERMITAGE AVE 7709 S HERMITAGE AVE 7709 S HERMITAGE AVE 7709 S HERMITAGE AVE 7709 S MARSHFIELD AVE 7708 S MARSHFIELD AVE 7709 S MARSHFIELD A | Owned by City | RS-3 RS-3 RS-3 RS-3 RS-3 RS-3 RS-3 RS-2 RS-2 RS-2 RS-3 RS-3 RS-3 RS-3 RS-3 RS-3 RS-3 RS-3 | 17 WEST ENGLEWOOD 17 WEST ENGLEWOOD 17 WEST ENGLEWOOD 17 WEST ENGLEWOOD 17 CHATHAM 17 GREATER GRAND CROSSING 17 ENGLEWOOD 17 WEST ENGLEWOOD 17 WEST ENGLEWOOD 17 WEST ENGLEWOOD 17 WEST ENGLEWOOD 18 WEST ENGLEWOOD 19 WEST ENGLEWOOD 17 WEST ENGLEWOOD 17 WEST ENGLEWOOD 18 WEST ENGLEWOOD 19 WEST ENGLEWOOD 17 WEST ENGLEWOOD 17 WEST ENGLEWOOD 17 WEST ENGLEWOOD 18 WEST ENGLEWOOD 19 WEST ENGLEWOOD 17 WEST ENGLEWOOD 17 WEST ENGLEWOOD 18 WEST ENGLEWOOD 19 WEST ENGLEWOOD 17 WEST ENGLEWOOD 17 WEST ENGLEWOOD 18 WEST ENGLEWOOD 19 WEST ENGLEWOOD 19 WEST ENGLEWOOD 17 GREATER GRAND CROSSING 19 GREATER GRAND CROSSING 19 GREATER GRAND CROSSING | Partially Verified Partially Verified Unverified | | |
| 20-19-323-039-0000 20-19-426-019-0000 20-19-426-019-0000 20-30-121-048-0000 20-19-422-039-0000 20-20-314-010-0000 20-331-112-002-0000 20-28-311-005-0000 20-29-219-036-0000 20-30-205-047-0000 20-30-205-047-0000 20-30-205-047-0000 20-313-030-0000 20-28-300-012-0000 20-19-430-029-0000 20-19-431-0000 20-28-314-007-0000 20-19-421-0000 20-19-421-0000 20-19-421-0000 20-19-421-0000 20-29-218-0000 20-29-218-0000 20-29-318-018-0000 20-29-318-018-0000 20-29-318-018-0000 20-29-318-018-0000 20-29-318-018-0000 20-29-318-018-0000 20-29-318-018-0000 20-29-318-018-0000 20-29-318-018-0000 20-29-318-018-0000 20-29-318-018-0000 20-29-318-018-0000 20-29-318-018-0000 20-29-318-018-0000 20-29-318-018-0000 20-29-318-018-0000 20-29-318-018-0000 20-29-318-018-0000 20-19-426-036-0000 20-19-426-036-0000 20-19-426-036-0000 20-19-426-036-0000 20-19-426-036-0000 20-19-426-036-0000 20-19-428-038-0000 20-19-428-038-0000 20-19-428-038-0000 20-19-428-038-0000 20-19-428-038-0000 20-19-428-038-0000 20-19-428-038-0000 20-19-428-038-0000 20-19-428-038-0000 20-28-318-024-0000 20-28-318-024-0000 20-28-318-024-0000 20-28-319-012-0000 20-28-319-012-0000 | 7043 S WOLCOTT AVE 7358 S SEELEY AVE 6338 S MARSHFIELD AVE 6827 S THROOP ST 7600 S NORMAL AVE 7302 S MORGAN ST 6756 S RACINE AVE 7314 S PAULINA ST 7158 S WINCHESTER AVE 7114 S PAULINA ST 7158 S WINCHESTER AVE 7151 W 69TH ST 6830 S THROOP ST 7545 S HALSTED ST 7024 S MARSHFIELD AVE 2025 W 70TH ST 7735 S STEWART AVE 1253 W MARQUETTE RD 1842 W 69TH ST 6920 S PAULINA ST 6920 S PAULINA ST 8047 S PARRHEL AVE 1823 W 69TH ST 7406 S PEORIA ST 7406 S PEORIA ST 7458 S FIELDING AVE 7314 S PEORIA ST 1650 W 71ST ST 6812 S LOOMIS BLVD 7028 S MARSHFIELD AVE 7039 S HERMITAGE AVE 7002 S HONORE ST 2012 W 70TH PL 2118 W 69TH ST 7230 S MARSHFIELD AVE 7002 S HONORE ST 2012 W 70TH PL 2118 W 69TH PL 2118 W 69TH PL 2118 W 69TH PL 2112 W 69TH PL 2112 W 69TH PL 2112 W 69TH PL 2112 W 69TH ST 7230 S MARSHFIELD AVE 7002 S MARSHFIELD AVE 7003 S MARSHFIELD AVE 7704 S STEWART AVE 7705 S STEWART AVE 7705 S STEWART AVE 7706 S STEWART AVE 7707 S STEWART AVE 7708 S STEWART AVE 7709 S STEWART AVE 7701 S NORMAL AVE 7725 S NORMAL AVE 7726 S NORMAL AVE 1260 W 73RD ST | Owned by City | RS-3 RS-3 RS-3 RS-3 RS-3 RS-3 RS-3 RS-3 | 17 WEST ENGLEWOOD 17 WEST ENGLEWOOD 17 WEST ENGLEWOOD 17 WEST ENGLEWOOD 17 CHATHAM 17 GREATER GRAND CROSSING 17 ENGLEWOOD 17 WEST ENGLEWOOD 17 CHATHAM 17 WEST ENGLEWOOD 18 GREATER GRAND CROSSING 17 WEST ENGLEWOOD 19 GREATER GRAND CROSSING 17 WEST ENGLEWOOD 17 GREATER GRAND CROSSING 17 ENGLEWOOD 17 GREATER GRAND CROSSING 17 ENGLEWOOD 17 GREATER GRAND CROSSING 17 WEST ENGLEWOOD 17 GREATER GRAND CROSSING 17 WEST ENGLEWOOD | Partially Verified Partially Verified Unverified | | |
| 20-19-323-039-0000 20-19-426-019-0000 20-19-421-048-0000 20-19-422-039-0000 20-20-314-010-0000 20-23-311-002-0000 20-28-311-002-0000 20-28-311-005-0000 20-30-205-047-0000 20-30-205-047-0000 20-30-205-047-0000 20-31-3030-0000 20-19-420-004-0000 20-19-430-029-0000 20-19-430-029-0000 20-19-430-029-0000 20-19-431-025-0000 20-19-431-025-0000 20-19-431-025-0000 20-19-431-025-0000 20-29-318-011-0000 20-29-318-011-0000 20-29-318-010-0000 20-29-318-010-0000 20-29-318-010-0000 20-29-318-010-0000 20-29-318-010-0000 20-29-318-010-0000 20-29-318-010-0000 20-29-318-010-0000 20-29-318-010-0000 20-29-318-010-0000 20-29-318-010-0000 20-29-318-010-0000 20-29-318-010-0000 20-29-318-010-0000 20-29-318-010-0000 20-39-318-010-0000 20-39-318-010-0000 20-39-318-010-0000 20-39-318-010-0000 20-39-318-010-0000 20-39-318-010-0000 20-39-318-010-0000 20-39-318-010-0000 20-39-318-010-0000 20-39-318-010-0000 20-39-318-010-0000 20-39-318-010-0000 20-39-318-010-0000 20-39-318-010-0000 20-39-318-010-0000 20-39-318-010-0000 20-39-318-010-0000 20-39-318-010-0000 20-39-318-010-0000 20-39-318-010-0000 20-39-318-010-0000 20-39-318-010-0000 20-39-318-010-0000 20-39-318-010-0000 20-39-318-010-0000 20-39-318-010-0000 20-39-318-010-0000 20-39-318-010-0000 20-39-318-010-0000 20-39-318-010-0000 20-39-318-010-0000 20-39-318-010-0000 20-39-318-010-0000 20-39-318-010-0000 20-39-318-010-0000 20-39-318-010-0000 20-39-318-010-0000 20-39-318-010-0000 20-39-318-010-0000 20-39-318-010-0000 20-39-318-010-0000 20-39-318-010-0000 20-39-318-010-0000 20-39-318-010-0000 20-39-318-010-0000 20-39-318-010-0000 20-39-318-010-0000 20-39-318-010-0000 20-39-318-010-0000 20-39-318-010-0000 20-39-318-010-0000 20-39-318-010-0000 20-39-318-010-0000 20-39-318-010-0000 20-39-318-010-0000 20-39-318-010-0000 20-39-318-010-0000 20-39-318-010-0000 20-39-318-010-0000 | 7043 S WOLCOTT AVE 7358 S SEELEY AVE 6338 S MARSHFIELD AVE 6827 S THROOP ST 523 W 80TH ST 7600 S NORMAL AVE 7302 S MORGAN ST 6756 S RACINE AVE 7314 S PAULINA ST 7158 S WINCHESTER AVE 7114 S PAULINA ST 7158 S WINCHESTER AVE 7151 W 69TH ST 6830 S THROOP ST 7545 S HALSTED ST 7024 S MARSHFIELD AVE 2025 W 70TH ST 7735 S STEWART AVE 12253 W MARQUETTE RD 1842 W 69TH ST 6920 S PAULINA ST 6920 S PAULINA ST 7614 S HALSTED ST 7623 S FIELDING AVE 1823 W 69TH ST 7634 S PEORIA ST 1650 W 71ST ST 6944 S PAULINA ST 6812 S LOOMIS BLVD 7028 S MARSHFIELD AVE 708 S STEWART AVE 7093 S HERMITAGE AVE 7002 S HONORE ST 2011 W 70TH PL 2115 W 69TH ST 1241 W 74TH ST 7230 S MARSHFIELD AVE 6800 S WINCHESTER AVE 7714 S NORMAL AVE 1422 S PEORIA ST 7751 S NORMAL AVE 1426 W 738D ST 1711 W 69TH ST | Owned by City | RS-3 RS-3 RS-3 RS-3 RS-3 RS-3 RS-3 RS-2 RS-2 RS-3 B1-2 RS-3 RS-3 RS-3 RS-3 RS-3 RS-3 RS-3 RS-3 | 17 WEST ENGLEWOOD 17 CHATHAM 17 GREATER GRAND CROSSING 17 ENGLEWOOD 17 WEST ENGLEWOOD 17 CHATHAM 17 WEST ENGLEWOOD 17 CHATHAM 17 WEST ENGLEWOOD 17 GREATER GRAND CROSSING 17 ENGLEWOOD 17 WEST ENGLEWOOD 17 GREATER GRAND CROSSING 17 ENGLEWOOD 17 GREATER GRAND CROSSING 17 ENGLEWOOD 17 WEST ENGLEWOOD 17 GREATER GRAND CROSSING 17 WEST ENGLEWOOD | Partially Verified Partially Verified Unverified | | |
| 20-19-323-039-0000 20-19-426-019-0000 20-19-426-019-0000 20-30-121-048-0000 20-19-422-039-0000 20-20-314-010-0000 20-331-112-002-0000 20-28-311-005-0000 20-29-219-036-0000 20-30-205-047-0000 20-30-205-047-0000 20-30-205-047-0000 20-313-030-0000 20-28-300-012-0000 20-19-430-029-0000 20-19-431-0000 20-28-314-007-0000 20-19-421-0000 20-19-421-0000 20-19-421-0000 20-19-421-0000 20-29-218-0000 20-29-218-0000 20-29-318-018-0000 20-29-318-018-0000 20-29-318-018-0000 20-29-318-018-0000 20-29-318-018-0000 20-29-318-018-0000 20-29-318-018-0000 20-29-318-018-0000 20-29-318-018-0000 20-29-318-018-0000 20-29-318-018-0000 20-29-318-018-0000 20-29-318-018-0000 20-29-318-018-0000 20-29-318-018-0000 20-29-318-018-0000 20-29-318-018-0000 20-29-318-018-0000 20-19-426-036-0000 20-19-426-036-0000 20-19-426-036-0000 20-19-426-036-0000 20-19-426-036-0000 20-19-426-036-0000 20-19-428-038-0000 20-19-428-038-0000 20-19-428-038-0000 20-19-428-038-0000 20-19-428-038-0000 20-19-428-038-0000 20-19-428-038-0000 20-19-428-038-0000 20-19-428-038-0000 20-28-318-024-0000 20-28-318-024-0000 20-28-318-024-0000 20-28-319-012-0000 20-28-319-012-0000 | 7043 S WOLCOTT AVE 7358 S SEELEY AVE 6338 S MARSHFIELD AVE 6827 S THROOP ST 7600 S NORMAL AVE 7302 S MORGAN ST 6756 S RACINE AVE 7314 S PAULINA ST 7158 S WINCHESTER AVE 7114 S PAULINA ST 7158 S WINCHESTER AVE 7151 W 69TH ST 6830 S THROOP ST 7545 S HALSTED ST 7024 S MARSHFIELD AVE 2025 W 70TH ST 7735 S STEWART AVE 1253 W MARQUETTE RD 1842 W 69TH ST 6920 S PAULINA ST 6920 S PAULINA ST 8047 S PARRHEL AVE 1823 W 69TH ST 7406 S PEORIA ST 7406 S PEORIA ST 7458 S FIELDING AVE 7314 S PEORIA ST 1650 W 71ST ST 6812 S LOOMIS BLVD 7028 S MARSHFIELD AVE 7039 S HERMITAGE AVE 7002 S HONORE ST 2012 W 70TH PL 2118 W 69TH ST 7230 S MARSHFIELD AVE 7002 S HONORE ST 2012 W 70TH PL 2118 W 69TH PL 2118 W 69TH PL 2118 W 69TH PL 2112 W 69TH PL 2112 W 69TH PL 2112 W 69TH PL 2112 W 69TH ST 7230 S MARSHFIELD AVE 7002 S MARSHFIELD AVE 7003 S MARSHFIELD AVE 7704 S STEWART AVE 7705 S STEWART AVE 7705 S STEWART AVE 7706 S STEWART AVE 7707 S STEWART AVE 7708 S STEWART AVE 7709 S STEWART AVE 7701 S NORMAL AVE 7725 S NORMAL AVE 7726 S NORMAL AVE 1260 W 73RD ST | Owned by City | RS-3 RS-3 RS-3 RS-3 RS-3 RS-3 RS-3 RS-3 | 17 WEST ENGLEWOOD 17 WEST ENGLEWOOD 17 WEST ENGLEWOOD 17 WEST ENGLEWOOD 17 CHATHAM 17 GREATER GRAND CROSSING 17 ENGLEWOOD 17 WEST ENGLEWOOD 17 CHATHAM 17 WEST ENGLEWOOD 18 GREATER GRAND CROSSING 17 WEST ENGLEWOOD 19 GREATER GRAND CROSSING 17 WEST ENGLEWOOD 17 GREATER GRAND CROSSING 17 ENGLEWOOD 17 GREATER GRAND CROSSING 17 ENGLEWOOD 17 GREATER GRAND CROSSING 17 WEST ENGLEWOOD 17 GREATER GRAND CROSSING 17 WEST ENGLEWOOD | Partially Verified Partially Verified Unverified | | |
| 20-19-323-039-0000 20-19-426-019-0000 20-31-01-048-0000 20-19-422-039-0000 20-20-314-010-0000 20-28-311-005-0000 20-28-311-005-0000 20-28-311-005-0000 20-29-219-036-0000 20-30-200-046-0000 20-19-420-004-0000 20-19-420-004-0000 20-19-430-029-0000 20-19-336-013-0000 20-28-310-0000 20-19-410-042-0000 20-19-410-042-0000 20-19-410-0000 20-19-410-0000 20-19-410-0000 20-19-410-0000 20-19-410-0000 20-19-410-0000 20-19-410-0000 20-19-410-0000 20-19-410-0000 20-19-410-0000 20-19-410-0000 20-19-421-0000 20-19-430-038-0000 20-19-430-038-0000 20-19-430-038-0000 20-19-430-038-0000 20-19-430-038-0000 20-19-430-038-0000 20-19-430-038-0000 20-19-430-038-0000 20-19-430-038-0000 20-19-430-038-0000 20-19-430-038-0000 20-19-430-038-0000 20-19-430-038-0000 20-19-430-038-0000 20-19-336-041-0000 20-19-336-041-0000 20-19-336-041-0000 20-19-336-041-0000 20-19-336-041-0000 20-19-336-041-0000 20-19-430-0000 20-19-430-0000 20-19-430-0000 20-19-430-0000 20-19-430-0000 20-19-430-0000 20-19-430-0000 20-19-430-0000 20-19-430-0000 20-19-430-0000 20-19-430-0000 20-19-430-0000 20-19-430-0000 20-19-430-0000 20-19-430-0000 20-19-430-0000 20-19-430-0000 20-19-430-0000 20-19-430-0000 20-19-430-0000 20-19-430-0000 20-19-430-0000 20-19-430-0000 20-19-430-0000 20-19-430-0000 20-19-430-0000 20-19-430-0000 20-19-430-0000 20-19-430-0000 20-19-430-0000 20-19-430-00000 20-19-430-0000 20-19-430-0000 20-19-430-0000 20-19-430-0000 20-19-430-0000 20-19-430-0000 20-19-430-0000 20-19-430-0000 20-19-430-0000 20-19-430-0000 20-19-430-0000 20-19-430-0000 20-19-430-0000 20-19-430-0000 20-19-430-0000 20-19-430-0000 20-19-430-00000 20-19-430-0000 20-19-430-0000 20-19-430-0000 20-19-430-0000 20-19-430-0000 20-19-430-0000 | 7043 S WOLCOTT AVE 7358 S SEELEY AVE 6938 S MARSHFIELD AVE 6938 S MARSHFIELD AVE 6932 S T HROOP ST 7600 S NORMAL AVE 7302 S MORGAN ST 6756 S RACINE AVE 7114 S PAULINA ST 7158 S WINCHESTER AVE 1751 W 69TH ST 6830 S THROOP ST 7645 S HALSTED ST 7024 S MARSHFIELD AVE 2025 W 70TH ST 7024 S MARSHFIELD AVE 2025 W 70TH ST 7035 S STEWART AVE 1253 W MARQUETTE RD 1842 W 69TH ST 6920 S PAULINA ST 8047 S PARNELL AVE 1823 W 69TH ST 1614 S HALSTED ST 1743 W 69TH ST 1743 W 69TH ST 1650 W 71ST ST 1650 W 71ST ST 6812 S LOOMIS BLVD 7028 S MARSHFIELD AVE 7039 S HERMITAGE AVE 7039 S MARSHFIELD AVE 7114 S W 69TH PL 1218 W 69TH PL 1218 W 69TH PL 1218 W 69TH PL 1218 W 69TH ST 1241 W 74TH ST 1230 S MARSHFIELD AVE 6800 S WINCHESTER AVE 7142 S PORMAL AVE 1260 W 73RD ST 1711 W 69TH ST 6818 S ELLZABETH ST | Owned by City Ow | RS-3 RS-3 RS-3 RS-3 RS-3 RS-3 RS-3 RS-3 | 17 WEST ENGLEWOOD 17 WEST ENGLEWOOD 17 WEST ENGLEWOOD 17 CHATHAM 17 GREATER GRAND CROSSING 17 ENGLEWOOD 17 WEST ENGLEWOOD 17 CHATHAM 17 WEST ENGLEWOOD 17 GREATER GRAND CROSSING 17 ENGLEWOOD 17 GREATER GRAND CROSSING 17 ENGLEWOOD 17 WEST ENGLEWOOD 17 GREATER GRAND CROSSING 17 ENGLEWOOD 17 GREATER GRAND CROSSING 17 ENGLEWOOD 17 GREATER GRAND CROSSING 17 WEST ENGLEWOOD | Partially Verified Partially Verified Unverified | | |

| 20-20-326-032-0000 | 7040 S BISHOP ST | Owned by City - | RS-3 | 17 WEST ENGLEWOOD | Unverified | |
|---------------------------------------------------------------------------------------------------------------------------------------------------------------------------------------------------------------------------------------------------------------------------------------------------------------------------------------------------------------------------------------------------------------------------------------------------------------------------------------------------------------------------------------|---------------------------------------------------------------------------------------------------------------------------------------------------------------------------------------------------------------------------------------------------------------------------------------------------------------------------------------------------------------------------------------------------------------------------------------------------------------------------------------------------------|-----------------------------------------------------------------------------------------------------------------------------------------------------------------------------------------------------------------------------------------------------------------------------------------------------------------------------------------------------------------------------------------------------------------------------------------------------------------------------------------------------------------------------------------------------------------------------------------------------------------------------------------|------------------------------------------------------------------------------------------------------------------------------------------------------------------------|------------------------------------------------------------------------------------------------------------------------------------------------------------------------------------------------------------------------------------------------------------------------------------------------------------------------------------------------------------------------------------------------------------------------------------------------------------------------------------------------------------------------------------|-------------------------------------------------------------------------------------------------------------------------------------------------------------------------------------------------------------------------------------------------------------------------------------------------------------------------------------------------------------------------------------------------------------------------------------------------------------------------------------------|-------------------------|
| 20-20-315-001-0000 | 6801 S ELIZABETH ST | Owned by City - | RS-3 | 17 WEST ENGLEWOOD | Unverified | |
| 20-19-421-007-0000 | 1709 W 69TH ST | Owned by City - | RS-3 | 17 WEST ENGLEWOOD | Unverified | |
| 20-28-318-014-0000 | 7729 S FIELDING AVE | Owned by City - | RT-4 | 17 GREATER GRAND CROSSING | Partially Verified | |
| 20-33-112-038-0000 | 504 W 81ST ST | Owned by City - | RS-3 | 17 CHATHAM | Partially Verified | |
| 20-19-419-003-0000 | 1819 W 69TH ST | Owned by city | RS-3 | 17 WEST ENGLEWOOD | Unverified | - |
| 20-29-123-028-0000 | 1302 W 73RD PL | Owned by City - | RS-2 | 17 WEST ENGLEWOOD | Unverified | - |
| 20-19-421-031-0000 | 6922 S PAULINA ST | Owned by City - | RS-3 | 17 WEST ENGLEWOOD | Partially Verified | |
| 20-28-318-034-0000 | 528 W 78TH ST | Owned by City - | RT-4 | 17 GREATER GRAND CROSSING | Partially Verified | |
| 20-28-414-022-0000 | 7736 S VINCENNES AVE | Owned by City - | C1-2 | 17 GREATER GRAND CROSSING | Unverified | = = |
| 20-19-422-030-0000 | 6920 S MARSHFIELD AVE | Owned by City - | RS-3 | 17 WEST ENGLEWOOD | Unverified | |
| 20-20-310-030-0000 | 6830 S BISHOP ST | Owned by City - | RS-3 | 17 WEST ENGLEWOOD | Unverified | = = |
| 20-19-430-030-0000 | 7024 S MARSHFIELD AVE | Owned by City - | RS-3 | 17 WEST ENGLEWOOD | Unverified | |
| 20-30-200-003-0000 | 1951 W 71ST ST | Owned by City - | RS-2 | 17 WEST ENGLEWOOD | Partially Verified | |
| 20-29-415-025-0000 | 7628 S HALSTED ST | Owned by City - | B1-2 | 17 AUBURN GRESHAM | Partially Verified | = = |
| 20-20-304-040-0000 | 6746 S ADA ST | Owned by City - | RS-3 | 17 WEST ENGLEWOOD | Unverified | = = |
| 20-29-222-027-0000 | 7310 S GREEN ST | Owned by City - | RS-3 | 17 ENGLEWOOD | Partially Verified | |
| 20-33-106-020-0000 | 416 W 79TH PL | Owned by City - | RS-3 | 17 CHATHAM | Unverified | |
| 20-19-419-001-0000 | 1825 W 69TH ST | Owned by City - | RS-3 | 17 WEST ENGLEWOOD | Unverified | - |
| 20-19-420-008-0000 | 1739 W 69TH ST | Owned by City - | RS-3 | 17 WEST ENGLEWOOD | Unverified | _ |
| 20-19-422-038-0000 | 6936 S MARSHFIELD AVE | Owned by City - | RS-3 | 17 WEST ENGLEWOOD | Partially Verified | _ |
| 20-29-218-025-0000 | 7300 S CARPENTER ST | Owned by City - | RS-3 | 17 ENGLEWOOD | Partially Verified | _ |
| 20-33-112-046-0000 | 513 W 80TH ST | Owned by City - | RS-3 | 17 CHATHAM | Unverified | _ |
| 20-19-412-044-0000 | 1734 W 69TH ST | Owned by City - | RS-3 | 17 WEST ENGLEWOOD | Unverified | _ |
| 20-19-420-005-0000 | 1745 W 69TH ST | Owned by City - | RS-3 | 17 WEST ENGLEWOOD | Unverified | |
| 20-19-412-041-0000 | 1740 W 69TH ST | Owned by City - | RS-3 | 17 WEST ENGLEWOOD | | |
| | | | | | Partially Verified | - |
| 20-19-425-028-0000 | 7012 S WOLCOTT AVE | Owned by City - | RS-3 | 17 WEST ENGLEWOOD | Partially Verified | - |
| 20-19-413-043-0000 | 1706 W 69TH ST | Owned by City - | RS-3 | 17 WEST ENGLEWOOD | Partially Verified | |
| 20-19-412-019-0000 | 6800 S HERMITAGE AVE | Owned by City - | RS-3 | 17 WEST ENGLEWOOD | Unverified | |
| 20-19-408-042-0000 | 1934 W 69TH ST | Owned by City - | RS-3 | 17 WEST ENGLEWOOD | Unverified | |
| 20-29-126-011-0000 | 1447 W 73RD PL | Owned by City - | RS-2 | 17 WEST ENGLEWOOD | Partially Verified | |
| 20-28-332-023-0000 | 7832 S STEWART AVE | Owned by City - | RT-4 | 17 GREATER GRAND CROSSING | Partially Verified | = = |
| 20-29-219-045-0000 | 7324 S MORGAN ST | Owned by City - | RS-3 | 17 ENGLEWOOD | Unverified | |
| 20-19-412-040-0000 | 1738 W 69TH ST | Owned by City - | RS-3 | 17 WEST ENGLEWOOD | Partially Verified | |
| 20-19-415-039-0000 | 6842 S ASHLAND AVE | Owned by City - | B3-2 | 17 WEST ENGLEWOOD | Partially Verified | |
| 20-28-320-005-0000 | 7715 S EGGLESTON AVE | Owned by City - | RT-4 | 17 GREATER GRAND CROSSING | Unverified | = = |
| 20-19-418-006-0000 | 1845 W 69TH ST | Owned by City - | RS-3 | 17 WEST ENGLEWOOD | Unverified | = = |
| 20-19-422-011-0000 | 6911 S PAULINA ST | Owned by City - | RS-3 | 17 WEST ENGLEWOOD | Unverified | |
| 20-29-420-019-0000 | 7714 S SANGAMON ST | Owned by City - | RS-3 | 17 AUBURN GRESHAM | Partially Verified | - |
| 20-19-416-005-0000 | 6921 S DAMEN AVE | Owned by City - | RS-3 | 17 WEST ENGLEWOOD | Unverified | _ |
| 20-20-310-021-0000 | 6806 S BISHOP ST | Owned by City - | RS-3 | 17 WEST ENGLEWOOD | Unverified | _ |
| 20-19-323-041-0000 | 6948 S BELL AVE | Owned by City - | RS-2 | 17 CHICAGO LAWN | Unverified | _ |
| 20-19-421-010-0000 | 1701 W 69TH ST | Owned by City - | RS-3 | 17 WEST ENGLEWOOD | Unverified | _ |
| 20-19-420-009-0000 | 1735 W 69TH ST | Owned by City - | RS-3 | 17 WEST ENGLEWOOD | Unverified | |
| 20-19-420-007-0000 | 1741 W 69TH ST | Owned by City - | RS-3 | 17 WEST ENGLEWOOD | Unverified | |
| | 516 W 81ST ST | | RS-3 | 17 CHATHAM | | |
| 20-33-112-044-0000 | | Owned by City - | | | Partially Verified | - |
| 20-19-421-017-0000 | 6933 S HERMITAGE AVE | Owned by City - | RS-3 | 17 WEST ENGLEWOOD | Partially Verified | |
| 20-19-414-034-0000 | 6844 S MARSHFIELD AVE | Owned by City - | RS-3 | 17 WEST ENGLEWOOD | Unverified | |
| 20-19-421-009-0000 | 1705 W 69TH ST | Owned by City - | RS-3 | 17 WEST ENGLEWOOD | Unverified | |
| 20-19-422-029-0000 | 6918 S MARSHFIELD AVE | Owned by City - | RS-3 | 17 WEST ENGLEWOOD | Unverified | |
| 20-20-315-016-0000 | 6841 S ELIZABETH ST | Owned by City - | RS-3 | 17 WEST ENGLEWOOD | Unverified | |
| 20-30-206-027-0000 | 7116 S MARSHFIELD AVE | Owned by City - | RS-2 | 17 WEST ENGLEWOOD | Unverified | = = |
| 19-25-214-029-0000 | 7228 S ARTESIAN AVE | Owned by City - | RS-3 | 18 CHICAGO LAWN | Unverified | |
| 19-36-227-047-0000 | 2540 W 82ND PL | Owned by City - | RS-2 | 18 ASHBURN | Unverified | |
| 19-25-205-004-0000 | 2517 W 71ST ST | Owned by City - | B3-1 | 18 CHICAGO LAWN | Unverified | |
| 20-31-318-001-0000 | 8500 S HOYNE AVE | Owned by City - | RS-2 | 18 AUBURN GRESHAM | Unverified | |
| 20-30-101-019-0000 | 7135 S CLAREMONT AVE | Owned by City - | RS-2 | 18 CHICAGO LAWN | Unverified | = = |
| 19-36-223-033-0000 | 8130 S WESTERN AVE | Owned by City - | B1-1 | 18 ASHBURN | Unverified | = = |
| 19-35-206-027-0000 | 3245 W COLUMBUS AVE | Owned by City - | M1-1 | 18 ASHBURN | Partially Verified | 6/23/1959 - |
| 19-25-206-033-0000 | 7134 S ARTESIAN AVE | Owned by City - | RS-3 | 18 CHICAGO LAWN | Verified | 10/31/2016 - |
| 19-36-223-039-0000 | 8146 S WESTERN AVE | Owned by City - | B1-1 | 18 ASHBURN | Unverified | - |
| 19-35-206-026-0000 | 3253 W COLUMBUS AVE | Owned by City - | M1-1 | 18 ASHBURN | Unverified | |
| 20-30-300-003-0000 | 7520 S CLAREMONT AVE | Owned by City Y | PMD13 | 18 ASHBURN | Partially Verified | - |
| 20-30-102-013-0000 | 7121 S OAKLEY AVE | Owned by City - | RS-2 | 18 CHICAGO LAWN | Unverified | _ |
| 20-30-314-002-0000 | 2151 W 78TH ST | Owned by City - | RS-2 | 18 AUBURN GRESHAM | Unverified | _ |
| 20-31-120-008-0000 | 8124 S HOYNE AVE | Owned by City - | M1-1 | 18 AUBURN GRESHAM | Unverified | _ |
| 19-25-206-037-0000 | 7146 S ARTESIAN AVE | Owned by City - | RS-3 | 18 CHICAGO LAWN | Unverified | _ |
| 19-34-303-001-0000 | 4447 W 84TH ST | Owned by City - | RS-2 | 18 ASHBURN | Unverified | |
| 19-35-128-036-0000 | 3620 W 83RD ST | Owned by City - | M1-1 | 18 ASHBURN | Unverified | |
| 19-35-312-011-0000 | 3746 W 84TH PL | Owned by City - | RS-2 | 18 ASHBURN | Unverified | |
| 19-36-101-045-0000 | 7911 S TROY ST | Owned by City - | RS-3 | 18 ASHBURN | Unverified | |
| 19-35-313-009-0000 | 8408 S LAWNDALE AVE | Owned by City - | RS-2 | 18 ASHBURN | Unverified | _ |
| 19-34-301-006-0000 | 4446 W 84TH ST | Owned by City - | RS-2 | 18 ASHBURN | | |
| 19-25-320-010-0000 | 2949 W 77TH ST | Owned by City - | RS-2 | 18 ASHBURN | Unverified | _ |
| 19-35-128-035-0000 | 3622 W 83RD ST | Owned by City - | RS-2 | 18 ASHBURN | Unverified | _ |
| 19-35-312-012-0000 | | , -, -, | | | | _ |
| | | Owned by City - | RS-2 | | | |
| | 3746 W 84TH PL | Owned by City - | RS-2 RS-1 | 18 ASHBURN | Unverified Unverified | |
| 25-06-501-003-0000 | 3746 W 84TH PL 9415 S CHARLES ST | Owned by City - | RS-1 | 18 ASHBURN 19 BEVERLY | Unverified | |
| 25-06-501-003-0000 25-18-419-009-0000 | 3746 W 84TH PL 9415 S CHARLES ST 11059 S HOMEWOOD AVE | Owned by City - Owned by City - | RS-1 B3-2 | 18 ASHBURN 19 BEVERLY 19 MORGAN PARK | Unverified Unverified | - |
| 25-06-501-003-0000 25-18-419-009-0000 25-19-202-013-0000 | 3746 W 84TH PL 9415 S CHARLES ST 11059 S HOMEWOOD AVE 11226 S VINCENNES AVE | Owned by City - Owned by City - Owned by City - | RS-1 B3-2 B3-1 | 18 ASHBURN 19 BEVERLY 19 MORGAN PARK 19 MORGAN PARK | Unverified Unverified Partially Verified | |
| 25-06-501-003-0000 25-18-419-009-0000 25-19-202-013-0000 25-19-202-011-0000 | 3746 W 84TH PL 9415 S CHARLES ST 11059 S HOMEWOOD AVE 11226 S VINCENNES AVE 11222 S VINCENNES AVE | Owned by City - Owned by City - Owned by City - Owned by City - | RS-1 B3-2 B3-1 B3-1 | 18 ASHBURN 19 BEVERLY 19 MORGAN PARK 19 MORGAN PARK 19 MORGAN PARK | Unverified Unverified Partially Verified Partially Verified | - - - |
| 25-06-501-003-0000 25-18-419-009-0000 25-19-202-013-0000 25-19-202-011-0000 25-19-202-008-0000 | 3746 W 84TH PL 9415 S CHARLES ST 11059 S HOMEWOOD AVE 11226 S VINCENNES AVE 11222 S VINCENNES AVE 11216 S VINCENNES AVE | Owned by City - | RS-1 B3-2 B3-1 B3-1 B3-1 | 18 ASHBURN 19 BEVERLY 19 MORGAN PARK 19 MORGAN PARK 19 MORGAN PARK 19 MORGAN PARK | Unverified Unverified Partially Verified Partially Verified Partially Verified | - - - - |
| 25-06-501-003-0000 25-18-419-009-0000 25-19-202-013-0000 25-19-202-011-0000 25-19-202-008-0000 25-19-202-014-0000 | 3746 W 84TH PL 9415 S CHARLES ST 11059 S HOMEWOOD AVE 11226 S VINCENNES AVE 11222 S VINCENNES AVE 11216 S VINCENNES AVE 11228 S VINCENNES AVE | Owned by City - | RS-1 B3-2 B3-1 B3-1 B3-1 RS-3 | 18 ASHBURN 19 BEVERLY 19 MORGAN PARK 19 MORGAN PARK 19 MORGAN PARK 19 MORGAN PARK 19 MORGAN PARK | Unverified Unverified Partially Verified Partially Verified Partially Verified Partially Verified | |
| 25-06-501-003-0000 25-18-419-009-0000 25-19-202-013-0000 25-19-202-011-0000 25-19-202-008-0000 25-19-202-014-0000 25-17-316-002-0000 | 3746 W 84TH PL 9415 S CHARLES ST 11059 S HOMEWOOD AVE 11226 S VINCENNES AVE 11222 S VINCENNES AVE 11216 S VINCENNES AVE 11218 S VINCENNES AVE 10900 S VINCENNES AVE | Owned by City - | RS-1 B3-2 B3-1 B3-1 B3-1 RS-3 PD 433 | 18 ASHBURN 19 BEVERLY 19 MORGAN PARK | Unverified Unverified Partially Verified Partially Verified Partially Verified Partially Verified Partially Verified | |
| 25-06-501-003-0000 25-18-419-009-0000 25-19-202-013-0000 25-19-202-011-0000 25-19-202-008-0000 25-19-202-014-0000 25-17-316-002-0000 25-17-316-002-0000 | 3746 W 84TH PL 9415 S CHARLES ST 11059 S HOMEWOOD AVE 11226 S VINCENNES AVE 11222 S VINCENNES AVE 11216 S VINCENNES AVE 11228 S VINCENNES AVE 11228 S VINCENNES AVE 11220 S CHURCH ST | Owned by City - | RS-1 B3-2 B3-1 B3-1 B3-1 RS-3 PD 433 RS-2 | 18 ASHBURN 19 BEVERLY 19 MORGAN PARK | Unverified Unverified Partially Verified Partially Verified Partially Verified Partially Verified Partially Verified Partially Verified | |
| 25-06-501-003-0000 25-18-419-009-0000 25-19-202-013-0000 25-19-202-011-0000 25-19-202-008-0000 25-19-202-014-0000 25-17-316-002-0000 25-19-210-021-0000 25-18-318-017-0000 | 3746 W 84TH PL 9415 S CHARLES ST 11059 S HOMEWOOD AVE 11226 S VINCENNES AVE 11222 S VINCENNES AVE 11226 S VINCENNES AVE 11228 S VINCENNES AVE 10900 S VINCENNES AVE 11220 S CHURCH ST 2150 W 110TH PL | Owned by City | RS-1 B3-2 B3-1 B3-1 B3-1 RS-3 PD 433 RS-2 RS-1 | 18 ASHBURN 19 BEVERLY 19 MORGAN PARK | Unverified Unverified Partially Verified | |
| 25-06-501-003-0000 25-18-419-009-0000 25-19-202-013-0000 25-19-202-011-0000 25-19-202-008-0000 25-19-202-014-0000 25-17-316-002-0000 25-19-210-021-0000 25-18-318-017-0000 25-06-422-011-0000 | 3746 W 84TH PL 9415 S CHARLES ST 11059 S HOMEWOOD AVE 11226 S VINCENNES AVE 11222 S VINCENNES AVE 11216 S VINCENNES AVE 11228 S VINCENNES AVE 10900 S VINCENNES AVE 11220 S CHURCH ST 2150 W 110TH PL 9457 S WINCHESTER AVE | Owned by City | RS-1 B3-2 B3-1 B3-1 B3-1 RS-3 PD 433 RS-2 RS-1 B1-1 | 18 ASHBURN 19 BEVERLY 19 MORGAN PARK | Unverified Unverified Partially Verified Unverified Unverified | |
| 25-06-501-003-0000 25-18-419-009-0000 25-19-202-013-0000 25-19-202-011-0000 25-19-202-008-0000 25-19-202-014-0000 25-19-210-0021-0000 25-19-318-002-0000 25-19-318-017-0000 25-19-202-011-0000 25-19-202-011-0000 | 3746 W 84TH PL 9415 S CHARLES ST 11059 S HOMEWOOD AVE 11226 S VINCENNES AVE 11222 S VINCENNES AVE 11228 S VINCENNES AVE 11228 S VINCENNES AVE 11290 S VINCENNES AVE 12900 S VINCENNES AVE 12120 S CHURCH ST 2150 W 110TH PL 9457 S WINCHESTER AVE 11220 S CINCENNES AVE | Owned by City | RS-1 B3-2 B3-1 B3-1 B3-1 RS-3 PD 433 RS-2 RS-1 B1-1 B3-1 | 18 ASHBURN 19 BEVERLY 19 MORGAN PARK 19 BEVERLY 19 BEVERLY 19 MORGAN PARK | Unverified Unverified Partially Verified | |
| 25-06-501-003-0000 25-18-419-009-0000 25-19-202-013-0000 25-19-202-011-0000 25-19-202-008-0000 25-19-202-014-0000 25-17-316-002-0000 25-19-210-021-0000 25-18-318-017-0000 25-06-422-011-0000 25-19-316-001-0000 25-17-316-001-0000 | 3746 W 84TH PL 9415 S CHARLES ST 11059 S HOMEWOOD AVE 11226 S VINCENNES AVE 11222 S VINCENNES AVE 11226 S VINCENNES AVE 11228 S VINCENNES AVE 11220 S CHURCH ST 2150 W 110TH PL 9457 S WINCHESTER AVE 11220 S VINCENNES AVE | Owned by City | RS-1 B3-2 B3-1 B3-1 B3-1 RS-3 PD 433 RS-2 RS-1 B1-1 B3-1 RS-2 | 18 ASHBURN 19 BEVERLY 19 MORGAN PARK 19 BORGAN PARK 19 BEVERLY 19 MORGAN PARK 19 MORGAN PARK | Unverified Unverified Partially Verified Unverified Unverified Unverified Unverified Unverified | |
| 25-06-501-003-0000 25-18-419-009-0000 25-19-202-0113-0000 25-19-202-011-0000 25-19-202-008-0000 25-19-202-014-0000 25-17-316-002-0000 25-19-210-021-0000 25-18-318-810-17-0000 25-19-202-010-0000 25-17-316-001-0000 25-17-316-001-0000 25-17-316-001-0000 | 3746 W 84TH PL 9415 S CHARLES ST 11059 S HOMEWOOD AVE 11226 S VINCENNES AVE 11226 S VINCENNES AVE 11216 S VINCENNES AVE 11216 S VINCENNES AVE 11200 S VINCENNES AVE 11200 S CHURCH ST 2150 W 110TH PL 9457 S WINCHESTER AVE 11220 S VINCENNES AVE 11250 S VINCENNES AVE 11251 W 109TH ST 10553 S CHURCH ST | Owned by City | RS-1 B3-2 B3-1 B3-1 B3-1 RS-3 PD 433 RS-2 RS-1 B1-1 B3-1 RS-2 RS-2 | 18 ASHBURN 19 BEVERLY 19 MORGAN PARK 19 BEVERLY 19 MORGAN PARK 19 BEVERLY 19 MORGAN PARK 19 BEVERLY | Unverified Unverified Partially Verified Unverified Partially Verified Unverified Partially Verified Partially Verified | |
| 25-06-501-003-0000 25-18-419-009-0000 25-19-202-013-0000 25-19-202-011-0000 25-19-202-008-0000 25-19-202-014-0000 25-19-216-0020 25-19-210-0010 25-19-210-0010 25-19-210-0000 25-19-316-001-0000 25-19-316-001-0000 25-19-316-001-0000 25-19-316-001-0000 25-19-209-026-0000 | 3746 W 84TH PL 9415 S CHARLES ST 11059 S HOMEWOOD AVE 11226 S VINCENNES AVE 11222 S VINCENNES AVE 11228 S VINCENNES AVE 11228 S VINCENNES AVE 11290 S VINCENNES AVE 12900 S VINCENNES AVE 12900 S VINCENNES AVE 12900 S VINCENNES AVE 12150 W 110TH PL 9457 S WINCHESTER AVE 11520 S VINCENNES AVE 1551 W 109TH ST 10533 S CHURCH ST 11228 S HERMOSA AVE | Owned by City | RS-1 B3-2 B3-1 B3-1 RS-3 PD 433 RS-2 RS-1 B1-1 B3-1 RS-2 RS-2 RS-2 | 18 ASHBURN 19 BEVERLY 19 MORGAN PARK 19 BEVERLY 19 MORGAN PARK | Unverified Unverified Partially Verified Unverified Partially Verified Unverified Partially Verified Unverified Unverified | |
| 25-06-501-003-0000 25-18-419-005-0000 25-19-202-013-0000 25-19-202-011-0000 25-19-202-008-0000 25-19-202-014-0000 25-17-316-002-0000 25-19-210-021-0000 25-19-210-021-0000 25-19-210-0010000 25-19-316-001-0000 25-17-316-001-0000 25-17-316-001-0000 25-17-316-001-0000 25-17-316-001-0000 25-119-209-026-0000 20-14-311-036-0000 | 3746 W 84TH PL 9415 S CHARLES ST 11059 S HOMEWOOD AVE 11226 S VINCENNES AVE 11222 S VINCENNES AVE 11226 S VINCENNES AVE 11228 S VINCENNES AVE 10900 S VINCENNES AVE 1220 S CHURCH ST 2150 W 110TH PL 9457 S WINCHESTER AVE 1220 S VINCENNES AVE 1551 W 109TH ST 10553 S CHURCH ST 11228 S HERMOSA AVE 11228 S HERMOSA AVE 1126 E 62ND ST | Owned by City | RS-1 B3-2 B3-1 B3-1 RS-3 PD 433 RS-2 RS-1 B1-1 B3-1 RS-2 RS-2 RS-2 | 18 ASHBURN 19 BEVERLY 19 MORGAN PARK 19 BEVERLY 19 MORGAN PARK 10 MORGAN PARK | Unverified Unverified Partially Verified Unverified Unverified Partially Verified Unverified Unverified Unverified Unverified Unverified Unverified | |
| 25-06-501-003-0000 25-18-419-009-0000 25-19-202-013-0000 25-19-202-011-0000 25-19-202-008-0000 25-19-202-014-0000 25-17-316-002-0000 25-19-210-021-0000 25-19-210-010-0000 25-19-202-010-0000 25-19-202-010-0000 25-17-316-001-0000 25-17-316-001-0000 25-17-316-001-0000 25-17-316-001-0000 25-17-316-001-0000 25-17-316-001-0000 25-17-316-001-0000 25-17-316-00000 20-14-417-021-0000 | 3746 W 84TH PL 9415 S CHARLES ST 11059 S HOMEWOOD AVE 11226 S VINCENNES AVE 11222 S VINCENNES AVE 11216 S VINCENNES AVE 11218 S VINCENNES AVE 10900 S VINCENNES AVE 11220 S CHURCH ST 2150 W 110TH PL 9457 S WINCHESTER AVE 11220 S VINCENNES AVE 11220 S CHURCH ST 11228 S HERMOSA AVE 1126 E 6200 S T 6136 S KIMBARK AVE | Owned by City | RS-1 B3-2 B3-1 B3-1 RS-3 PD 433 RS-2 RS-1 B1-1 B3-1 RS-2 RS-2 RS-2 RS-2 RS-2 | 18 ASHBURN 19 BEVERLY 19 MORGAN PARK 19 BEVERLY 19 MORGAN PARK 19 BEVERLY 19 MORGAN PARK 19 BEVERLY 20 MORGAN PARK 21 BEVERLY 22 MORGAN PARK 23 BEVERLY 24 MORGAN PARK 25 WOODLAWN 26 WOODLAWN | Unverified Unverified Partially Verified Unverified Unverified Partially Verified Unverified | |
| 25-06-501-003-0000 25-18-419-009-0000 25-19-202-013-0000 25-19-202-011-0000 25-19-202-008-0000 25-19-202-014-0000 25-19-316-002-0000 25-19-316-002-0000 25-19-210-021-0000 25-19-202-011-0000 25-19-202-010-0000 25-17-316-001-0000 25-17-316-001-0000 25-17-131-049-0000 25-19-209-026-0000 20-14-311-036-00000 20-14-311-036-00000 20-15-312-011-00000 | 3746 W 84TH PL 9415 S CHARLES ST 11059 S HOMEWOOD AVE 11226 S VINCENNES AVE 11222 S VINCENNES AVE 11226 S VINCENNES AVE 11228 S VINCENNES AVE 10900 S VINCENNES AVE 1220 S CHURCH ST 2150 W 110TH PL 9457 S WINCHESTER AVE 1220 S VINCENNES AVE 1551 W 109TH ST 10553 S CHURCH ST 11228 S HERMOSA AVE 11228 S HERMOSA AVE 1126 E 62ND ST | Owned by City | RS-1 B3-2 B3-1 B3-1 RS-3 PD 433 RS-2 RS-1 B1-1 B3-1 RS-2 RS-2 RS-2 RS-2 RM-5 RM-5 | 18 ASHBURN 19 BEVERLY 19 MORGAN PARK 19 BEVERLY 19 MORGAN PARK 19 BEVERLY 19 MORGAN PARK 19 BEVERLY 19 MORGAN PARK 20 WOODLAWN 20 WOODLAWN 20 WASHINGTON PARK | Unverified Unverified Partially Verified Unverified Partially Verified Unverified Unverified Unverified Unverified Unverified Unverified Unverified Unverified | |
| 25-06-501-003-0000 25-18-419-009-0000 25-19-202-013-0000 25-19-202-011-0000 25-19-202-008-0000 25-19-202-014-0000 25-17-316-002-0000 25-19-210-021-0000 25-19-210-010-0000 25-19-202-010-0000 25-19-202-010-0000 25-17-316-001-0000 25-17-316-001-0000 25-17-316-001-0000 25-17-316-001-0000 25-17-316-001-0000 25-17-316-001-0000 25-17-316-001-0000 25-17-316-00000 20-14-417-021-0000 | 3746 W 84TH PL 9415 S CHARLES ST 11059 S HOMEWOOD AVE 11226 S VINCENNES AVE 11222 S VINCENNES AVE 11216 S VINCENNES AVE 11218 S VINCENNES AVE 10900 S VINCENNES AVE 11220 S CHURCH ST 2150 W 110TH PL 9457 S WINCHESTER AVE 11220 S VINCENNES AVE 11220 S CHURCH ST 11228 S HERMOSA AVE 1126 E 6200 S T 6136 S KIMBARK AVE | Owned by City | RS-1 B3-2 B3-1 B3-1 RS-3 PD 433 RS-2 RS-1 B1-1 B3-1 RS-2 RS-2 RS-2 RS-2 RS-2 | 18 ASHBURN 19 BEVERLY 19 MORGAN PARK 19 BEVERLY 19 MORGAN PARK 19 BEVERLY 19 MORGAN PARK 19 BEVERLY 20 MORGAN PARK 21 BEVERLY 22 MORGAN PARK 23 BEVERLY 24 MORGAN PARK 25 WOODLAWN 26 WOODLAWN | Unverified Unverified Partially Verified Unverified Unverified Partially Verified Unverified | |
| 25-06-501-003-0000 25-18-419-009-0000 25-19-202-013-0000 25-19-202-011-0000 25-19-202-008-0000 25-19-202-014-0000 25-19-316-002-0000 25-19-316-002-0000 25-19-210-021-0000 25-19-202-011-0000 25-19-202-010-0000 25-17-316-001-0000 25-17-316-001-0000 25-17-131-049-0000 25-19-209-026-0000 20-14-311-036-00000 20-14-311-036-00000 20-15-312-011-00000 | 3746 W 84TH PL 9415 S CHARLES ST 11059 S HOMEWOOD AVE 11226 S VINCENNES AVE 11222 S VINCENNES AVE 11226 S VINCENNES AVE 11216 S VINCENNES AVE 11208 S VINCENNES AVE 11209 S CHURCH ST 2150 W 110TH PL 9457 S WINCHESTER AVE 11220 S VINCENNES AVE 1551 W 109TH ST 10553 S CHURCH ST 11228 S HERMOSA AVE 1126 E 62ND ST 1136 S KIMBARK AVE 6205 S STATE ST | Owned by City | RS-1 B3-2 B3-1 B3-1 RS-3 PD 433 RS-2 RS-1 B1-1 B3-1 RS-2 RS-2 RS-2 RS-2 RM-5 RM-5 | 18 ASHBURN 19 BEVERLY 19 MORGAN PARK 19 BEVERLY 19 MORGAN PARK 19 BEVERLY 19 MORGAN PARK 19 BEVERLY 19 MORGAN PARK 20 WOODLAWN 20 WOODLAWN 20 WASHINGTON PARK | Unverified Unverified Partially Verified Unverified Partially Verified Unverified Unverified Unverified Unverified Unverified Unverified Unverified Unverified | |
| 25-06-501-003-0000 25-18-419-009-0000 25-19-202-013-0000 25-19-202-011-0000 25-19-202-008-0000 25-19-202-014-0000 25-19-210-021-0000 25-19-210-021-0000 25-19-210-021-0000 25-19-210-0000 25-19-316-001-0000 25-17-316-001-0000 25-17-316-001-0000 25-17-313-049-0000 25-19-209-026-0000 20-14-311-036-0000 20-15-312-009-0000 | 3746 W 84TH PL 9415 S CHARLES ST 11059 S HOMEWOOD AVE 11226 S VINCENNES AVE 11222 S VINCENNES AVE 11228 S VINCENNES AVE 11228 S VINCENNES AVE 11290 S VINCENNES AVE 11290 S VINCENNES AVE 1220 S CHURCH ST 2150 W 110TH PL 9457 S WINCHESTER AVE 11220 S VINCENNES AVE 1551 W 109TH ST 10553 S CHURCH ST 11228 S HERMOSA AVE 1126 E 62ND ST 6136 S KIMBARK AVE 620S S STATE ST 6152 S STATE ST | Owned by City | RS-1 B3-2 B3-1 B3-1 B3-1 RS-3 RS-2 RS-1 B1-1 RS-2 RS-2 RS-2 RM-5 RM-5 RM-5 RM-5 RM-5 RM-5 RM-5 RM-5 | 18 ASHBURN 19 BEVERLY 19 MORGAN PARK 19 BEVERLY 19 MORGAN PARK 19 BEVERLY 19 MORGAN PARK 20 WOODLAWN 20 WASHINGTON PARK 20 GREATER GRAND CROSSING | Unverified Unverified Partially Verified Unverified Partially Verified Unverified | 1/18/2005 - |
| 25-06-501-003-0000 25-18-419-009-0000 25-19-202-0113-0000 25-19-202-011-0000 25-19-202-008-0000 25-19-202-014-0000 25-19-202-014-0000 25-17-316-002-0000 25-19-210-021-0000 25-19-202-010-0000 25-19-202-010-0000 25-17-316-001-0000 25-17-316-001-0000 25-17-316-010-0000 25-17-313-049-0000 25-19-209-026-00000 20-14-312-011-00000 20-15-312-011-00000 20-15-312-011-00000 20-15-312-011-0000000000000000000000000000000 | 3746 W 84TH PL 9415 S CHARLES ST 11059 S HOMEWOOD AVE 11226 S VINCENNES AVE 11222 S VINCENNES AVE 11216 S VINCENNES AVE 11218 S VINCENNES AVE 10900 S VINCENNES AVE 10900 S VINCENNES AVE 11220 S CHURCH ST 2150 W 110TH PL 9457 S WINCHESTER AVE 11220 S VINCENNES AVE 11220 S VINCENNES AVE 11220 S VINCENNES AVE 11220 S VINCENS AVE 11220 S VINCENNES AVE 11220 S VINCENNES AVE 11218 S HERMOSA AVE 11226 E GEND ST 6136 S KIMBARK AVE 6205 S STATE ST 61512 S STATE ST 805 W 63RD ST | Owned by City | RS-1 B3-2 B3-1 B3-1 B3-1 RS-3 PD 433 RS-2 RS-1 B1-1 B3-1 RS-2 RS-2 RS-2 RM-5 M1-2 M1-2 | 18 ASHBURN 19 BEVERLY 19 MORGAN PARK 10 WOODLAWN 10 WOODLAWN 10 WOODLAWN 10 WASHINGTON PARK 10 GREATER GRAND CROSSING 10 EVELEWOOD | Unverified Unverified Partially Verified Unverified Verified Verified | 1/18/2005 - |
| 25-06-501-003-0000 25-18-419-009-0000 25-19-202-013-0000 25-19-202-011-0000 25-19-202-008-0000 25-19-202-014-0000 25-19-210-021-0000 25-19-210-021-0000 25-18-318-017-0000 25-08-318-017-0000 25-19-202-010-0000 25-17-316-001-0000 25-17-316-001-0000 25-17-316-001-0000 25-17-316-001-0000 20-13-312-001-0000 20-13-312-001-0000 20-15-312-001-0000 20-15-312-001-0000 20-15-312-001-0000 20-15-312-001-0000 20-16-302-0017-0000 | 3746 W 84TH PL 9415 S CHARLES ST 11059 S HOMEWOOD AVE 11226 S VINCENNES AVE 11222 S VINCENNES AVE 11226 S VINCENNES AVE 11216 S VINCENNES AVE 11228 S VINCENNES AVE 11220 S CHURCH ST 2150 W 110TH PL 9457 S WINCHESTER AVE 11220 S CHURCH ST 11220 S CHURCH ST 11220 S CHURCH ST 11220 S CHURCH ST 10553 S CHURCH ST 11286 S ERBMOSA AVE 1126 E 62ND ST 6136 S KIMBARK AVE 6205 S STATE ST 6152 S STATE ST 6152 S STATE ST 6153 S GROST 5944 S WALLACE ST | Owned by City | RS-1 B3-2 B3-1 B3-1 B3-1 RS-3 PD 433 RS-2 RS-1 B3-1 B3-1 RS-2 RS-2 RS-2 RM-5 M1-2 M1-2 M1-2 | 18 ASHBURN 19 BEVERLY 19 MORGAN PARK 19 BEVERLY 19 MORGAN PARK 19 BEVERLY 19 MORGAN PARK 20 WOODLAWN 20 WOODLAWN 20 WOODLAWN 20 WASHINGTON PARK 20 GREATER GRAND CROSSING 20 ENGLEWOOD 20 ENGLEWOOD | Unverified Unverified Partially Verified Unverified | 1/18/2005 |
| 25-06-501-003-0000 25-18-419-005-0000 25-19-202-013-0000 25-19-202-011-0000 25-19-202-014-0000 25-19-202-014-0000 25-19-202-014-0000 25-19-210-021-0000 25-19-210-021-0000 25-19-210-021-0000 25-19-316-001-0000 25-17-316-001-0000 25-17-316-001-0000 25-17-316-001-0000 25-17-316-001-0000 25-17-316-001-0000 25-17-316-001-0000 25-17-316-001-0000 20-14-311-036-0000 20-14-312-001-0000 20-15-312-001-0000 20-15-312-001-0000 20-16-302-017-0000 20-16-302-017-0000 | 3746 W 84TH PL 9415 S CHARLES ST 11059 S HOMEWOOD AVE 11226 S VINCENNES AVE 11222 S VINCENNES AVE 11222 S VINCENNES AVE 11228 S VINCENNES AVE 11290 S VINCENNES AVE 10900 S VINCENNES AVE 1220 S CHURCH ST 2150 W 110TH PL 9457 S WINCHESTER AVE 11220 S VINCENNES AVE 1551 W 109TH ST 10553 S CHURCH ST 11228 S HERMOSA AVE 1126 E 62ND ST 6136 S KIMBARK AVE 620S S STATE ST 6152 S STATE ST 805 W G3RD ST 9944 S WALLACE ST 515 W 65TH ST | Owned by City | RS-1 B3-2 B3-1 B3-1 B3-1 RS-3 PD 433 RS-2 RS-1 B1-1 B3-1 RS-2 RS-2 RS-2 RS-5 RM-5 RM-5 M1-2 C1-2 M1-2 C1-2 | 18 ASHBURN 19 BEVERLY 19 MORGAN PARK 19 BEVERLY 19 MORGAN PARK 19 BEVERLY 19 MORGAN PARK 20 WOODLAWN 20 WOODLAWN 20 WOODLAWN 20 WOODLAWN 20 GREATER GRAND CROSSING 20 ENGLEWOOD 20 ENGLEWOOD | Unverified Unverified Partially Verified Unverified Partially Verified Unverified | 1/18/2005 - 5/22/1995 - |
| 25-06-501-003-0000 25-18-419-009-0000 25-19-2013-0000 25-19-202-011-0000 25-19-202-014-0000 25-19-202-014-0000 25-19-202-014-0000 25-19-210-021-0000 25-19-210-021-0000 25-19-210-0010 25-19-202-010-0000 25-19-202-010-0000 25-17-316-001-0000 25-17-316-001-0000 25-17-316-001-0000 25-17-316-010-0000 25-19-209-026-00000 20-14-312-011-00000 20-15-312-011-00000 20-15-312-011-00000 20-15-312-011-00000 20-16-302-017-00000 20-16-302-017-00000 20-21-1120-0000000000000000000000 | 3746 W 84TH PL 9415 S CHARLES ST 11059 S HOMEWOOD AVE 11226 S VINCENNES AVE 11222 S VINCENNES AVE 11228 S VINCENNES AVE 11228 S VINCENNES AVE 11228 S VINCENNES AVE 11220 S CHURCH ST 2150 W 110TH PL 9457 S WINCHESTER AVE 11220 S VINCENNES AVE 11220 S VINCENNES AVE 11220 S VINCENNES AVE 11220 S VINCENNES AVE 1151 W 109TH ST 11228 S HERMOSA AVE 1126 E 62ND ST 11228 S HERMOSA AVE 1126 E 52ND ST 1125 S STATE ST 1125 S STATE ST 1125 S STATE ST 1125 S STATE ST 1125 W 65TH ST 1125 W 65TH ST | Owned by City | RS-1 B3-2 B3-1 B3-1 B3-1 RS-3 PD 433 RS-2 RS-1 B1-1 B3-1 RS-2 RS-2 RS-2 RM-5 M1-2 M1-2 M1-2 RT-4 | 18 ASHBURN 19 BEVERLY 19 MORGAN PARK 20 WOODLAWN 20 WOODLAWN 20 WASHINGTON PARK 20 GREATER GRAND CROSSING 20 ENGLEWOOD 20 ENGLEWOOD 20 ENGLEWOOD 20 ENGLEWOOD | Unverified Unverified Partially Verified Unverified | - - - |
| 25-06-501-003-0000 25-18-419-009-0000 25-19-202-011-0000 25-19-202-011-0000 25-19-202-008-0000 25-19-202-008-0000 25-19-202-008-0000 25-19-210-0021-0000 25-18-318-017-0000 25-18-318-017-0000 25-19-202-010-0000 25-17-316-001-0000 25-17-316-001-0000 25-17-316-001-0000 25-17-316-001-0000 20-14-311-036-0000 20-14-311-036-0000 20-15-312-009-0000 20-15-312-009-0000 20-15-312-009-0000 20-15-312-009-0000 20-15-312-009-0000 20-15-312-009-0000 20-11-19-006-00000 20-21-1119-006-00000 20-21-111-005-00000 20-21-111-015-00000 | 3746 W 84TH PL 9415 S CHARLES ST 11059 S HOMEWOOD AVE 11226 S VINCENNES AVE 11222 S VINCENNES AVE 11216 S VINCENNES AVE 11216 S VINCENNES AVE 11216 S VINCENNES AVE 11220 S CHURCH ST 2150 W 1107H PL 9457 S WINCHESTER AVE 11220 S CHURCH ST 11220 S CHURCH ST 11220 S CHURCH ST 10553 S CHURCH ST 11226 E 62ND ST 6136 S KIMBARK AVE 6205 S STATE ST 6152 S STATE ST 6154 S GARD ST 515 W 657H ST 515 W 657H ST 435 W 657H ST 435 W 657H ST | Owned by City | RS-1 B3-2 B3-1 B3-1 B3-1 RS-3 PD 433 RS-2 RS-1 B1-1 RS-2 RS-2 RS-2 RM-5 RM-5 RM-5 M1-2 C1-2 M1-2 RT-4 RT-4 | 18 ASHBURN 19 BEVERLY 19 MORGAN PARK 19 BEVERLY 19 MORGAN PARK 19 BEVERLY 19 MORGAN PARK 20 WOODLAWN 20 ENGLEWOOD | Unverified Unverified Partially Verified Unverified | |

| 20.00.420.046.0000 | 1302 W 51ST ST | Ownerd by City | D2 2 | 20 NEW CITY | Manifel at | 2/42/4000 |
|------------------------------------------|------------------------------------------|------------------------------------|--------------|------------------------------|----------------------------------------------|----------------------------|
| 20-08-129-046-0000 20-16-113-023-0000 | 1302 W 5151 ST 5710 S UNION AVE | Owned by City - Owned by City - | B3-2 RS-3 | 20 NEW CITY 20 ENGLEWOOD | Verified Verified | 3/12/1998 - 3/20/2006 - |
| 20-09-309-018-0000 | 5243 S EMERALD AVE | Owned by City - | RS-3 | 20 NEW CITY | Verified | 6/16/2004 - |
| 20-16-220-017-0000 | 5809 S PERRY AVE | Owned by City - | RS-3 | 20 WASHINGTON PARK | Partially Verified | 12/10/1919 - |
| 20-23-113-036-0000 | 6554 S DREXEL AVE | Owned by City - | RT-4 | 20 WOODLAWN | Partially Verified - | ,, |
| 20-23-113-035-0000 | 6552 S DREXEL AVE | Owned by City - | RT-4 | 20 WOODLAWN | Partially Verified - | - |
| 20-23-106-037-0000 | 6341 S ELLIS AVE | Owned by City - | RT-4 | 20 WOODLAWN | Partially Verified - | - |
| 20-23-104-074-0000 | 6450 S INGLESIDE AVE | Owned by City - | RT-4 | 20 WOODLAWN | Partially Verified - | - |
| 20-23-110-035-0000 | 6454 S MINERVA AVE | Owned by City - | RT-4 | 20 WOODLAWN | Partially Verified - | - |
| 20-23-100-018-0000 | 6354 S MARYLAND AVE | Owned by City - | RM-5 | 20 WOODLAWN | Partially Verified - | - |
| 20-23-106-013-0000 20-16-311-011-0000 | 6343 S ELLIS AVE 501 W 60TH ST | Owned by City - Owned by City - | RT-4 RS-3 | 20 WOODLAWN 20 ENGLEWOOD | Partially Verified - Partially Verified - | - |
| 20-23-104-007-0000 | 6331 S DREXEL AVE | Owned by City - | RT-4 | 20 WOODLAWN | Partially Verified - | _ |
| 20-23-204-001-0000 | 1204 E 63RD ST | Owned by City - | PD 723 | 20 WOODLAWN | Verified | 7/15/1979 - |
| 20-20-223-034-0000 | 6558 S HALSTED ST | Owned by City - | B3-2 | 20 ENGLEWOOD | Partially Verified - | - |
| 20-21-117-023-0000 | 6537 S UNION AVE | Owned by City - | RT-4 | 20 ENGLEWOOD | Partially Verified - | = |
| 20-21-119-016-0000 | 504 W 65TH PL | Owned by City - | RT-4 | 20 ENGLEWOOD | Partially Verified - | - |
| 20-20-223-021-0000 | 6506 S HALSTED ST | Owned by City - | B3-2 | 20 ENGLEWOOD | Partially Verified - | - |
| 20-20-223-020-0000 | 6502 S HALSTED ST | Owned by City - | B3-2 | 20 ENGLEWOOD | Partially Verified - | - |
| 20-21-114-028-0000 | 6432 S STEWART AVE | Owned by City - | RT-4 | 20 ENGLEWOOD | Partially Verified - | - |
| 20-21-114-037-0000 | 6443 S EGGLESTON AVE | Owned by City - | RT-4 | 20 ENGLEWOOD | Partially Verified - | - |
| 20-16-320-029-0000 20-16-313-022-0000 | 6140 S STEWART AVE 544 W 61ST ST | Owned by City - | RS-3 RS-3 | 20 ENGLEWOOD 20 ENGLEWOOD | Partially Verified - | - |
| 20-14-408-010-0000 | 6149 S KIMBARK AVE | Owned by City - Owned by City - | RS-3 RM-5 | 20 WOODLAWN | Partially Verified - Partially Verified - | - |
| 20-22-206-001-0000 | 703 E 63RD ST | Owned by City - | B3-3 | 20 WOODLAWN | Verified | 9/10/1998 - |
| 20-23-220-006-0000 | 1419 E 65TH PL | Owned by City - | RM-5 | 20 WOODLAWN | Verified | 10/22/1996 - |
| 20-14-317-015-0000 | 1116 E 63RD ST | Owned by City - | PD 723 | 20 WOODLAWN | Verified | 12/23/1998 - |
| 20-16-323-023-0000 | 438 W ENGLEWOOD AVE | Owned by City - | RS-3 | 20 ENGLEWOOD | Verified | 11/9/1998 - |
| 20-23-210-012-0000 | 6442 S KIMBARK AVE | Owned by City - | RS-2 | 20 WOODLAWN | Unverified - | - |
| 20-23-100-016-0000 | 6350 S MARYLAND AVE | Owned by City - | RM-5 | 20 WOODLAWN | Unverified - | = |
| 20-23-101-017-0000 | 852 E 64TH ST | Owned by City - | RM-5 | 20 WOODLAWN | Unverified - | - |
| 20-23-105-009-0000 | 6344 S INGLESIDE AVE | Owned by City - | RT-4 | 20 WOODLAWN | Unverified - | - |
| 20-14-316-026-0000 | 1000 E 63RD ST | Owned by City - | PD 723 | 20 WOODLAWN | Unverified - | - |
| 20-14-318-016-0000 | 1160 E 63RD ST | Owned by City - | PD 723 | 20 WOODLAWN | Unverified - | - |
| 20-08-305-006-0000 | 1309 W 51ST ST | Owned by City - | B3-2 | 20 NEW CITY | Verified | 6/8/2004 - |
| 20-22-204-003-0000 | 611 E 63RD ST | Owned by City - | B3-3 | 20 WOODLAWN | Unverified - | - |
| 20-15-116-017-0000 | 5722 S PRAIRIE AVE | Owned by City - | RM-5 | 20 WASHINGTON PARK | Unverified - | - |
| 20-16-212-011-0000 20-16-100-073-0000 | 5702 S LA SALLE ST 5659 S HALSTED ST | Owned by City - Owned by City - | RS-3 C1-2 | 20 ENGLEWOOD 20 ENGLEWOOD | Unverified - Unverified - | = |
| 20-16-100-075-0000 | 5545 S HALSTED ST | Owned by City - Owned by City - | B3-2 | 20 ENGLEWOOD 20 ENGLEWOOD | Unverified - | - |
| 20-16-101-025-0000 | 5621 S EMERALD AVE | Owned by City - | RS-3 | 20 ENGLEWOOD 20 ENGLEWOOD | Unverified - | |
| 20-16-101-045-0000 | 5526 S UNION AVE | Owned by City - | RS-3 | 20 ENGLEWOOD 20 ENGLEWOOD | Unverified - | |
| 20-16-102-029-0000 | 5541 S UNION AVE | Owned by City - | RS-3 | 20 ENGLEWOOD | Unverified - | = |
| 20-16-415-009-0000 | 6123 S STEWART AVE | Owned by City - | RS-3 | 20 ENGLEWOOD | Unverified - | - |
| 20-16-415-011-0000 | 6125 S STEWART AVE | Owned by City - | RS-3 | 20 ENGLEWOOD | Unverified - | - |
| 20-16-415-042-0000 | 338 W 61ST PL | Owned by City - | RS-3 | 20 ENGLEWOOD | Unverified - | = |
| 20-16-422-015-0000 | 218 W 63RD ST | Owned by City - | M1-2 | 20 ENGLEWOOD | Unverified - | = |
| 20-15-122-023-0000 | 5806 S PRAIRIE AVE | Owned by City - | B3-3 | 20 WASHINGTON PARK | Unverified - | - |
| 20-15-313-057-0000 | 6671 S MICHIGAN AVE | Owned by City - | RT-4 | 20 GREATER GRAND CROSSING | Unverified - | - |
| 20-15-316-006-0000 | 6129 S PRAIRIE AVE | Owned by City - | RM-5 | 20 WASHINGTON PARK | Unverified - | - |
| 20-15-123-009-0000 | 5855 S PRAIRIE AVE | Owned by City - | RM-5 | 20 WASHINGTON PARK | Unverified - | - |
| 20-16-402-009-0000 | 327 W 59TH PL | Owned by City - | RS-3 | 20 ENGLEWOOD | Unverified - | - |
| 20-15-404-022-0000 | 6026 S ST LAWRENCE AVE | Owned by City - Owned by City - | RM-5 C1-2 | 20 WOODLAWN | Unverified - | - |
| 20-16-112-008-0000 20-16-112-011-0000 | 5727 S HALSTED ST 5737 S HALSTED ST | Owned by City - Owned by City - | C1-2 C1-2 | 20 ENGLEWOOD 20 ENGLEWOOD | Unverified - Unverified - | - |
| 20-16-409-015-0000 | 315 W 60TH PL | Owned by City - | RS-3 | 20 ENGLEWOOD 20 ENGLEWOOD | Unverified - | - |
| 20-16-409-020-0000 | 338 W 61ST ST | Owned by City - | RS-3 | 20 ENGLEWOOD 20 ENGLEWOOD | Unverified - | _ |
| 20-08-124-022-0000 | 5051 S ASHLAND AVE | Owned by City - | B3-2 | 20 NEW CITY | Unverified - | = |
| 20-15-317-001-0000 | 6109 S CALUMET AVE | Owned by City - | RT-3.5 | 20 WASHINGTON PARK | Unverified - | - |
| 20-15-111-006-0000 | 5625 S PRAIRIE AVE | Owned by City - | RM-5 | 20 WASHINGTON PARK | Unverified - | - |
| 20-15-111-007-0000 | 5643 S PRAIRIE AVE | Owned by City - | RM-5 | 20 WASHINGTON PARK | Unverified - | - |
| 20-08-107-028-0000 | 4743 S ELIZABETH ST | Owned by City - | RS-3 | 20 NEW CITY | Unverified - | - |
| 20-08-307-014-0000 | 5129 S ELIZABETH ST | Owned by City - | RT-4 | 20 NEW CITY | Unverified - | - |
| 20-08-411-003-0000 | 5205 S CARPENTER ST | Owned by City - | RS-3 | 20 NEW CITY | Unverified - | = |
| 20-08-416-001-0000 | 5301 S MAY ST | Owned by City - | RS-3 | 20 NEW CITY | Unverified - | - |
| 20-15-100-006-0000 | 5527 S STATE ST | Owned by City - | B1-2 | 20 WASHINGTON PARK | Unverified - | - |
| 20-08-310-006-0000 | 5217 S LAFLIN ST | Owned by City - | RS-3 | 20 NEW CITY | Unverified - | - |
| 20-08-115-046-0000 20-08-214-033-0000 | 4852 S RACINE AVE 5026 S MAY ST | Owned by City - Owned by City - | RS-3 RS-3 | 20 NEW CITY 20 NEW CITY | Unverified - Unverified - | - |
| 20-09-309-020-0000 | 5249 S EMERALD AVE | Owned by City - | RS-3 | 20 NEW CITY | Unverified - | _ |
| 20-08-422-036-0000 | 5334 S HALSTED ST | Owned by City - | C1-2 | 20 NEW CITY | Unverified - | - |
| 20-08-426-023-0000 | 5420 S MORGAN ST | Owned by City - | RS-3 | 20 NEW CITY | Unverified - | - |
| 20-15-108-001-0000 | 5601 S WABASH AVE | Owned by City - | RT-4 | 20 WASHINGTON PARK | Unverified - | - |
| 20-15-108-030-0000 | 5624 S MICHIGAN AVE | Owned by City - | RM-5 | 20 WASHINGTON PARK | Unverified - | - |
| 20-08-401-002-0000 | 5103 S MAY ST | Owned by City - | B3-2 | 20 NEW CITY | Unverified - | - |
| 20-08-216-038-0000 | 1054 W 51ST ST | Owned by City - | B3-2 | 20 NEW CITY | Unverified - | - |
| 20-08-216-046-0000 | 1032 W 51ST ST | Owned by City - | B3-2 | 20 NEW CITY | Unverified - | - |
| 20-08-220-002-0000 | 5039 S MORGAN ST | Owned by City - | RS-3 | 20 NEW CITY | Unverified - | - |
| 20-08-401-049-0000 20-08-402-024-0000 | 5159 S MAY ST 5100 S CARPENTER ST | Owned by City - Owned by City - | RS-3 B3-2 | 20 NEW CITY 20 NEW CITY | Unverified - Unverified - | = |
| 20-08-402-040-0000 | 5146 S CARPENTER ST | Owned by City - | RS-3 | 20 NEW CITY | Unverified - | - |
| 20-15-303-027-0000 | 5922 S PRAIRIE AVE | Owned by City - | RM-5 | 20 WASHINGTON PARK | Unverified - | _ |
| 20-08-407-030-0000 | 824 W 52ND ST | Owned by City - | RS-3 | 20 NEW CITY | Unverified - | _ |
| 20-08-407-031-0000 | 820 W 52ND ST | Owned by City - | RS-3 | 20 NEW CITY | Unverified - | - |
| 20-08-129-028-0000 | 5024 S THROOP ST | Owned by City - | RS-3 | 20 NEW CITY | Unverified - | - |
| 20-08-129-035-0000 | 5040 S THROOP ST | Owned by City - | RS-3 | 20 NEW CITY | Unverified - | = |
| 20-08-130-028-0000 | 5024 S ELIZABETH ST | Owned by City - | RS-3 | 20 NEW CITY | Unverified - | - |
| 20-08-130-033-0000 | 5038 S ELIZABETH ST | Owned by City - | RS-3 | 20 NEW CITY | Unverified - | - |
| 20-15-109-049-0000 | 5638 S INDIANA AVE | Owned by City - | RM-5 | 20 WASHINGTON PARK | Unverified - | - |
| 20-23-110-036-0000 | 6452 S MINERVA AVE | Owned by City - | RT-4 | 20 WOODLAWN | Unverified - | - |
| 20-21-204-031-0000 | 6210 S STEWART AVE | Owned by City - | RS-3 | 20 ENGLEWOOD | Unverified - | - |
| 20-22-228-026-0000 | 6612 S CHAMPLAIN AVE | Owned by City - Owned by City - | RT-4 | 20 WOODLAWN | Unverified - | - |
| 20-22-200-032-0000 20-22-202-001-0000 | 6350 S VERNON AVE 6305 S EBERHART AVE | Owned by City - Owned by City - | RT-4 B3-3 | 20 WOODLAWN 20 WOODLAWN | Unverified - Unverified - | - |
| 20-21-210-024-0000 | 6542 S ROSS AVE | Owned by City - | RT-4 | 20 ENGLEWOOD | Unverified - | - |
| 20-16-414-044-0000 | 6016 S STATE ST | Owned by City - | C1-2 | 20 WASHINGTON PARK | Verified | 4/15/2005 - |
| 20-15-312-031-0000 | 6140 S STATE ST | Owned by City - | M1-2 | 20 GREATER GRAND CROSSING | Unverified - | -//13/2003 |
| 20-22-205-006-0000 | 655 E 63RD ST | Owned by City - | B3-3 | 20 WOODLAWN | Unverified - | - |
| 20-16-300-082-0000 | 5940 S UNION AVE | Owned by City - | RS-3 | 20 ENGLEWOOD | Unverified - | - |
| 20-21-112-035-0000 | 6450 S NORMAL BLVD | Owned by City - | RT-4 | 20 ENGLEWOOD | Unverified - | - |
| 20-08-411-013-0000 | 5225 S CARPENTER ST | Owned by City - | RS-3 | 20 NEW CITY | Unverified - | - |
| | | | | | | |

| | 6151 S STATE ST | Owned by City | - | M1-2 | 20 WASHINGTON PARK | Unverified | = | - |
|--------------------------------------------------------------------------------------------------------------------------------------------------------------------------------------------------------------------------------------------------------------------------------------------------------------------------------------------------------------------------------------------------------------------------------------------------------------------------------------------------------------------------------------------------------------------------------------------------------------------------------------------------------------------------------------------------------------------------------------------------------------------------------------------------------------------------------------------------------------------------------------------------------------------------------------------------------------------------------------------------------------------------------------------------------------------------------------------------------------------------------------------------------------------------------------------------------------------------------------------------------------------------------------------------------------------------------------------------------------------------------------------------------------------------------------------------------------------------------------------------------------------------------------------------------------------------------------------------------------------------------------------------------------------------------------------------------------------------------------------------------------------------------------------------------------------------------------------------------------------------------------------------------------------------------------------------------------------------------------------------------------------------------------------------------------------------------------------------------------------------------|--------------------------------------------------------------------------------------------------------------------------------------------------------------------------------------------------------------------------------------------------------------------------------------------------------------------------------------------------------------------------------------------------------------------------------------------------------------------------------------------------------------------------------------------------------------------------------------------------------------------------------------------------------------------------------------------------------------------------------------------------------------------------------------------------------------------------------------------------------------------------------------------------------------------------------------------------------------------------------------------------------------------------------------------------------------------------------------------------------------------------------------------------------------------------------------------------------------------------------------------------------------------------------------------------------------------------------------------------------------------------------------------------------------------------------------------------------------------------------------------------------------------------------------------------------------------------------------------------------------------------------------------------------------------------------------------------------------------------------------------------------------------------------------------------------------------------------------------------------------------------------------------------------------------------------------------------------------------------------------------------------------------------------------------------------------------------------------------------------------------------------|--------------------------------------------------------------------------------------------------------------------------------------------------------------------------------------------------------------------------------------------------------------------------------------------------------------------------------------------------------------------------------------------------------------------------------------------------------------------------------------------------------------------------------------------------------------------------------------------------------------------------------------------------------------------------------------------------------------------------------------------------------------------------------------------------------------------------------------------------------------------------------------------------------------------------------------------------------------------------------------------------------------------------------------------------------------------------------------------------------------------------------------------------------------------------------------------------------------------------------------------------------------------------------------------------------------------------------------------------------------------------------------------------------------------------------------------------------------------------------------------------------------------------------------------------------------------------------------------------------------------------------------------------------------------------------------------------------------------------------------------------------------------------------------------------------------------------------------------------------------------------------------------------------------------------------------------------------------------------------------------------------------------------------------------------------------------------------------------------------------------------------|------------------|--------------------------------------------------------------------------------------------------------------------------------------------------------------------------------------------------------------------------------------------------------------------------------------------------------------------------------------------------------------------------------------------------------------------------------------------------------------------------------------------------------------------------------------------------------------------------------------------------------------------------------------------------------------------------------------------------------------------------------------------------------------------------------------------------------------------------------------------------------------------------------------------------------------------------------------------------------------------------------------------------------------------------------------------------------------------------------------------------------------------------------------------------------------------------------------------------------------------------------------------------------------------------------------------------------------------------------------------------------------------------------------------------------------------------------------------------------------------------------------------------------------------------------------------------------------------------------------------------------------------------------------------------------------------------------------------------------------------------------------------------------------------------------------------------------------------------------------------------------------------------------------------------------------------------------------------------------------------------------------------------------------------------------------------------------------------------------------------------------------------------------------------------------------------------------------------------------------------------------------------------------------------------------------------------------------------------------------------------------------------------------------------------------------------------------------------------------------------------------------------------------------------------------------------------------------------------------------------------------------------------------------------------------------------------------------------------------------------------------------------------------------------------------------------------------------------------------------|--------------------------------------------------------------------------------------------------------------------------------------------------------------------------------------------------------------------------------------------------------------------------------------------------------------------------------------------------------------------------------------------------------------------------------------------------------------------------------------------------------------------------------------------------------------------------------------------------------------------------------------------------------------------------------------------------------------------------------------------------------------------------------------------------------------------------------------------------------------------------------------------------------------------------------------------------------------------------------------------------------------------------------------------------------------------------------------------------------------------------------------------------------------------------------------------------------------------------------------------------------------------------------------------------------------------------------------------------------------------------------------------------------------------------------------------------------------------------------------------------------------------------------------------------------------------------------------------------------------------------------------------------------------------------------------------------------------------------------------------------------------------------------------------------------------------------------------------------------------------------------------------------------------------------------------------------------------------------------------------------------------------------------------------------------------------------------------------------------------------------------|-----------------------------------------------------------------------------------------------------------------------------------------------------------------------------------------------------------------------------------------------------------------------------------------------------------------------------------------------------------------------------------------------------------------------------------------------------------------------------------------------------------------------------------------------------------------------------------------------------------------------------------------------------------------------------------------------------------------------------------------------------------------------------------------------------------------------------------------------|--------------------------------|---|
| | 6150 S STATE ST | Owned by City | - | M1-2 | 20 GREATER GRAND CROSSING | Unverified | - | - |
| 20-15-312-042-0000 | 6130 S STATE ST | Owned by City | - | M1-2 | 20 GREATER GRAND CROSSING | Unverified | - | - |
| 20-16-302-005-0000 | 5921 S LOWE AVE | Owned by City | - | M1-2 | 20 ENGLEWOOD | Unverified | - | - |
| 20-16-309-017-0000 | 611 W 60TH ST | Owned by City | - | RS-3 | 20 ENGLEWOOD | Unverified | = | - |
| 20-16-302-031-0000 | 600 W 60TH ST | Owned by City | - | RS-3 | 20 ENGLEWOOD | Unverified | - | _ |
| | 6528 S HALSTED ST | Owned by City | _ | B3-2 | 20 ENGLEWOOD | Unverified | _ | _ |
| | 6524 S NORMAL BLVD | Owned by City | _ | RT-4 | 20 ENGLEWOOD | Unverified | _ | _ |
| | 6434 S PARNELL AVE | | | | | | | |
| | | Owned by City | - | RT-4 | 20 ENGLEWOOD | Unverified | - | - |
| | 6415 S PARNELL AVE | Owned by City | - | RT-4 | 20 ENGLEWOOD | Unverified | - | - |
| 20-21-105-038-0000 | 6358 S NORMAL BLVD | Owned by City | - | RT-4 | 20 ENGLEWOOD | Unverified | - | - |
| 20-16-317-032-0000 | 6114 S STEWART AVE | Owned by City | - | RS-3 | 20 ENGLEWOOD | Unverified | - | - |
| 20-16-314-027-0000 | 424 W 61ST ST | Owned by City | - | RS-3 | 20 ENGLEWOOD | Unverified | - | - |
| 20-07-223-027-0000 | 4922 S ASHLAND AVE | Owned by City | - | B3-2 | 20 NEW CITY | Unverified | = | - |
| 20-22-215-001-0000 | 6407 S EVANS AVE | Owned by City | Υ | RT-4 | 20 WOODLAWN | Partially Verified | - | _ |
| | 5839 S SHIELDS AVE | Owned by City | _ | RS-3 | 20 ENGLEWOOD | Unverified | = | _ |
| | 5815 S INDIANA AVE | Owned by City | _ | RM-5 | 20 WASHINGTON PARK | Verified | 9/19/1980 | _ |
| | 700 W GARFIELD BLVD | | _ | | | | | |
| | | Owned by City | - | RS-3 | 20 NEW CITY | Verified | 1/9/2002 | |
| | 5700 S EMERALD AVE | Owned by City | - | RS-3 | 20 ENGLEWOOD | Verified | 8/18/1999 | |
| 20-08-129-019-0000 | 5000 S THROOP ST | Owned by City | - | RS-3 | 20 NEW CITY | Verified | 12/15/1999 | - |
| 20-08-430-013-0000 | 5436 S HALSTED ST | Owned by City | - | B3-2 | 20 NEW CITY | Verified | 12/16/1998 | - |
| 20-08-127-037-0000 | 1424 W 51ST ST | Owned by City | - | B3-2 | 20 NEW CITY | Verified | 3/9/2005 | - |
| 20-23-115-029-0000 | 6528 S ELLIS AVE | Owned by City | - | RT-4 | 20 WOODLAWN | Partially Verified | - | _ |
| | 6526 S ELLIS AVE | Owned by City | _ | RT-4 | 20 WOODLAWN | Partially Verified | _ | _ |
| | 6524 S ELLIS AVE | | | RT-4 | 20 WOODLAWN | Partially Verified | | |
| | | Owned by City | - | | | | - | - |
| | 1415 E 65TH PL | Owned by City | - | RM-5 | 20 WOODLAWN | Partially Verified | - | - |
| | 1436 E 65TH PL | Owned by City | - | RM-5 | 20 WOODLAWN | Partially Verified | - | - |
| 20-23-115-001-0000 | 6503 S INGLESIDE AVE | Owned by City | - | RT-4 | 20 WOODLAWN | Partially Verified | - | - |
| 20-16-314-004-0000 | 447 W 60TH PL | Owned by City | - | RS-3 | 20 ENGLEWOOD | Partially Verified | = | - |
| | 6236 S UNIVERSITY AVE | Owned by City | - | PD 723 | 20 WOODLAWN | Partially Verified | - | _ |
| | 4842 S MAY ST | Owned by City | _ | M2-2 | 20 NEW CITY | Verified | 2/19/2004 | _ |
| | 506 W 65TH PL | | | RT-4 | 20 NEW CITY 20 ENGLEWOOD | Partially Verified | 2/15/2004 | |
| | | Owned by City | - | | | , | - | - |
| | 6421 S NORMAL BLVD | Owned by City | - | RT-4 | 20 ENGLEWOOD | Partially Verified | = | - |
| 20-21-105-042-0000 | 412 W 64TH ST | Owned by City | - | RT-4 | 20 ENGLEWOOD | Partially Verified | - | - |
| 20-21-104-023-0000 | 6315 S PARNELL AVE | Owned by City | - | PD 280 | 20 ENGLEWOOD | Partially Verified | - | - |
| 20-21-106-021-0000 | 6306 S EGGLESTON AVE | Owned by City | - | PD 280 | 20 ENGLEWOOD | Partially Verified | - | _ |
| | 410 W 62ND ST | Owned by City | - | RS-3 | 20 ENGLEWOOD | Partially Verified | - | _ |
| | 520 W 61ST PL | Owned by City | | RS-3 | 20 ENGLEWOOD | Partially Verified | | |
| | | | | | | | | |
| | 6110 S NORMAL BLVD | Owned by City | - | RS-3 | 20 ENGLEWOOD | Partially Verified | - | - |
| | 6108 S NORMAL BLVD | Owned by City | - | RS-3 | 20 ENGLEWOOD | Partially Verified | - | - |
| 20-22-205-014-0000 | 6329 S CHAMPLAIN AVE | Owned by City | - | RT-4 | 20 WOODLAWN | Verified | 10/25/1979 | - |
| 20-22-213-036-0000 | 642 E 65TH ST | Owned by City | - | RT-4 | 20 WOODLAWN | Verified | 9/27/1990 | - |
| 20-15-123-004-0000 | 5823 S PRAIRIE AVE | Owned by City | - | RM-5 | 20 WASHINGTON PARK | Verified | 3/31/1977 | _ |
| | 5144 S CARPENTER ST | Owned by City | _ | RS-3 | 20 NEW CITY | Verified | 11/30/1999 | |
| | 1408 E 65TH PL | | | RM-5 | 20 WOODLAWN | Unverified | 11,30,1333 | |
| | | Owned by City | - | | | | - | - |
| | 6405 S WOODLAWN AVE | Owned by City | - | RS-2 | 20 WOODLAWN | Unverified | - | - |
| 20-23-203-015-0000 | 6345 S DORCHESTER AVE | Owned by City | - | PD 456 | 20 WOODLAWN | Unverified | - | - |
| 20-23-101-006-0000 | 6347 S MARYLAND AVE | Owned by City | - | RM-5 | 20 WOODLAWN | Unverified | - | - |
| 20-14-317-027-0000 | 1128 E 63RD ST | Owned by City | - | PD 723 | 20 WOODLAWN | Unverified | = | - |
| 20-14-317-029-0000 | 6244 S UNIVERSITY AVE | Owned by City | - | PD 723 | 20 WOODLAWN | Unverified | - | _ |
| | 6215 S UNIVERSITY AVE | Owned by City | _ | RM-5 | 20 WOODLAWN | Unverified | _ | _ |
| | 1304 W 51ST ST | | | | | | 12/30/1999 | |
| | | | | | | | | - |
| | | Owned by City | - | B3-2 | 20 NEW CITY | Verified | 12/30/1999 | |
| 20-22-204-004-0000 | 615 E 63RD ST | Owned by City | - | B3-3 | 20 WOODLAWN | Unverified | - | - |
| 20-22-204-004-0000 | | | - | | | | - | - |
| 20-22-204-004-0000 20-15-117-009-0000 | 615 E 63RD ST | Owned by City | - | B3-3 | 20 WOODLAWN | Unverified | - - - | - |
| 20-22-204-004-0000 20-15-117-009-0000 20-16-216-042-0000 | 615 E 63RD ST 5743 S PRAIRIE AVE 5800 S PRINCETON AVE | Owned by City Owned by City Owned by City | - - - - | B3-3 RM-5 RS-3 | 20 WOODLAWN 20 WASHINGTON PARK 20 ENGLEWOOD | Unverified Unverified Unverified | | - |
| 20-22-204-004-0000 20-15-117-009-0000 20-16-216-042-0000 20-16-100-026-0000 | 615 E 63RD ST 5743 S PRAIRIE AVE 5800 S PRINCETON AVE 5631 S HALSTED ST | Owned by City Owned by City Owned by City Owned by City | - | B3-3 RM-5 RS-3 C1-2 | 20 WOODLAWN 20 WASHINGTON PARK 20 ENGLEWOOD 20 ENGLEWOOD | Unverified Unverified Unverified Unverified | 12/30/1555 | |
| 20-22-204-004-0000 20-15-117-009-0000 20-16-216-042-0000 20-16-100-026-0000 20-16-120-008-0000 | 615 E 63RD ST 5743 S PRAIRIE AVE 5800 S PRINCETON AVE 5631 S HALSTED ST 5839 S HALSTED ST | Owned by City Owned by City Owned by City Owned by City Owned by City | - | B3-3 RM-5 RS-3 C1-2 M1-2 | 20 WOODLAWN 20 WASHINGTON PARK 20 ENGLEWOOD 20 ENGLEWOOD 20 ENGLEWOOD | Unverified Unverified Unverified Unverified Unverified | | |
| 20-22-204-004-0000 20-15-117-009-0000 20-16-216-042-0000 20-16-100-026-0000 20-16-120-008-0000 20-16-200-012-0000 | 615 E 63RD ST 5743 S PRAIRIE AVE 5800 S PRINCETON AVE 5631 S HALSTED ST 5839 S HALSTED ST 5529 S STEWART AVE | Owned by City Owned by City Owned by City Owned by City Owned by City Owned by City | - - - | B3-3 RM-5 RS-3 C1-2 M1-2 RS-3 | 20 WOODLAWN 20 WASHINGTON PARK 20 ENGLEWOOD 20 ENGLEWOOD 20 ENGLEWOOD 20 ENGLEWOOD | Unverified Unverified Unverified Unverified Unverified Unverified | 12/30/1355 - - - - | |
| 20-22-204-004-0000 20-15-117-009-0000 20-16-216-042-0000 20-16-100-026-0000 20-16-120-008-0000 20-16-120-0012-0000 20-16-415-012-0000 | 615 E 63RD ST 5743 S PRAIRIE AVE 5800 S PRINCETON AVE 5631 S HALSTED ST 5839 S HALSTED ST 52529 S STEWART AVE 6125 S STEWART AVE | Owned by City Owned by City Owned by City Owned by City Owned by City Owned by City Owned by City | - - - - | B3-3 RM-5 RS-3 C1-2 M1-2 RS-3 RS-3 | 20 WOODLAWN 20 WASHINGTON PARK 20 ENGLEWOOD 20 ENGLEWOOD 20 ENGLEWOOD 20 ENGLEWOOD 20 ENGLEWOOD 20 ENGLEWOOD | Unverified Unverified Unverified Unverified Unverified Unverified Unverified | | |
| 20-22-204-004-0000 20-15-117-009-0000 20-16-216-042-0000 20-16-100-026-0000 20-16-120-008-0000 20-16-200-012-0000 20-16-415-012-0000 20-16-415-012-0000 20-16-219-043-0000 | 615 E 63RD ST 5743 S PRAIRIE AVE 5800 S PRINCETON AVE 5631 S HALSTED ST 5839 S HALSTED ST 5529 S STEWART AVE 6125 S STEWART AVE 5756 S PERRY AVE | Owned by City | - - - | B3-3 RM-5 RS-3 C1-2 M1-2 RS-3 RS-3 M1-1 | 20 WOODLAWN 20 WASHINGTON PARK 20 ENGLEWOOD 20 ENGLEWOOD 20 ENGLEWOOD 20 ENGLEWOOD 20 ENGLEWOOD 20 ENGLEWOOD 20 WASHINGTON PARK | Unverified Unverified Unverified Unverified Unverified Unverified Unverified Unverified | 12/30/1399 | |
| 20-22-204-004-0000 20-15-117-009-0000 20-16-116-042-0000 20-16-100-026-0000 20-16-120-008-0000 20-16-120-008-0000 20-16-415-012-0000 20-16-219-043-0000 20-15-123-013-0000 | 615 E 63RD ST 5743 S PRAIRIE AVE 5800 S PRINCETON AVE 5631 S HALSTED ST 5839 S HALSTED ST 5529 S STEWART AVE 6125 S STEWART AVE 5756 S PERRY AVE 5814 S CALUMET AVE | Owned by City Owned by City Owned by City Owned by City Owned by City Owned by City Owned by City | - - - - | B3-3 RM-5 RS-3 C1-2 M1-2 RS-3 RS-3 M1-1 RM-5 | 20 WOODLAWN 20 WASHINGTON PARK 20 ENGLEWOOD 20 ENGLEWOOD 20 ENGLEWOOD 20 ENGLEWOOD 20 ENGLEWOOD 20 ENGLEWOOD | Unverified | 12/30/1379 | |
| 20-22-204-004-0000 20-15-117-009-0000 20-16-116-042-0000 20-16-100-026-0000 20-16-120-008-0000 20-16-120-008-0000 20-16-415-012-0000 20-16-219-043-0000 20-15-123-013-0000 | 615 E 63RD ST 5743 S PRAIRIE AVE 5800 S PRINCETON AVE 5631 S HALSTED ST 5839 S HALSTED ST 5529 S STEWART AVE 6125 S STEWART AVE 5756 S PERRY AVE | Owned by City | - - - - | B3-3 RM-5 RS-3 C1-2 M1-2 RS-3 RS-3 M1-1 | 20 WOODLAWN 20 WASHINGTON PARK 20 ENGLEWOOD 20 ENGLEWOOD 20 ENGLEWOOD 20 ENGLEWOOD 20 ENGLEWOOD 20 ENGLEWOOD 20 WASHINGTON PARK | Unverified Unverified Unverified Unverified Unverified Unverified Unverified Unverified | 12/30/1999 | |
| 20-22-204-004-0000 20-15-117-009-0000 20-16-110-009-0000 20-16-100-026-0000 20-16-120-008-0000 20-16-120-0012-0000 20-16-219-043-0000 20-16-219-043-0000 20-15-123-013-0000 20-16-123-077-0000 | 615 E 63RD ST 5743 S PRAIRIE AVE 5800 S PRINCETON AVE 5631 S HALSTED ST 5839 S HALSTED ST 5529 S STEWART AVE 6125 S STEWART AVE 5756 S PERRY AVE 5814 S CALUMET AVE | Owned by City | - - - - | B3-3 RM-5 RS-3 C1-2 M1-2 RS-3 RS-3 M1-1 RM-5 | 20 WOODLAWN 20 WASHINGTON PARK 20 ENGLEWOOD 20 ENGLEWOOD 20 ENGLEWOOD 20 ENGLEWOOD 20 ENGLEWOOD 20 WASHINGTON PARK 20 WASHINGTON PARK | Unverified | 12/30/1399 | |
| 20-22-204-004-0000 20-15-117-009-0000 20-16-116-0042-0000 20-16-100-026-0000 20-16-120-008-0000 20-16-200-012-0000 20-16-219-043-0000 20-16-219-043-0000 20-15-123-013-0000 20-15-123-013-0000 20-16-10-0000 20-16-10-0000 | 615 E 63RD ST 5743 S PRAIRIE AVE 5800 S PRINCETON AVE 5631 S HALSTED ST 5839 S HALSTED ST 529 S STEWART AVE 6125 S STEWART AVE 5756 S PERRY AVE 5814 S CALUMET AVE 5634 S LOWE AVE | Owned by City Owned by City | - - - - | B3-3 RM-5 RS-3 C1-2 M1-2 RS-3 RS-3 M1-1 RM-5 RS-3 | 20 WOODLAWN 20 WASHINGTON PARK 20 ENGLEWOOD 20 ENGLEWOOD 20 ENGLEWOOD 20 ENGLEWOOD 20 ENGLEWOOD 20 ENGLEWOOD 20 WASHINGTON PARK 20 WASHINGTON PARK 20 ENGLEWOOD | Unverified | 11/30/1999 | |
| 20-22-204-004-0000 20-15-117-009-0000 20-16-116-042-0000 20-16-100-026-0000 20-16-120-008-0000 20-16-120-008-0000 20-16-219-043-0000 20-16-219-043-0000 20-16-122-077-0000 20-16-102-077-0000 20-16-102-075-0000 20-16-400-035-0000 | 615 E 63RD ST 5743 S PRAIRIE AVE 5800 S PRINCETON AVE 5631 S HALSTED ST 5839 S HALSTED ST 5529 S STEWART AVE 6125 S STEWART AVE 5756 S PERRY AVE 5814 S CALUMET AVE 5634 S LOWE AVE 5922 S PRINCETON AVE 341 W 59TH PL | Owned by City Owned by City | - - - - | B3-3 RM-5 RS-3 C1-2 M1-2 RS-3 RS-3 M1-1 RM-5 RS-3 RS-3 RS-3 | 20 WOODLAWN 20 WASHINGTON PARK 20 ENGLEWOOD 20 ENGLEWOOD 20 ENGLEWOOD 20 ENGLEWOOD 20 ENGLEWOOD 20 WASHINGTON PARK 20 WASHINGTON PARK 20 ENGLEWOOD 20 ENGLEWOOD 20 ENGLEWOOD 20 ENGLEWOOD | Unverified | | |
| 20-22-204-004-0000 20-15-117-009-0000 20-16-110-009-0000 20-16-100-026-0000 20-16-120-008-0000 20-16-120-008-0000 20-16-219-043-0000 20-16-219-043-0000 20-16-102-077-0000 20-16-400-035-0000 20-16-400-035-0000 20-16-418-007-0000 | 615 E 63RD ST 5743 S PRAIRIE AVE 5800 S PRINCETON AVE 5631 S HALSTED ST 5839 S HALSTED ST 5839 S TEWART AVE 6125 S STEWART AVE 6125 S STEWART AVE 5756 S PERRY AVE 5814 S CALUMET AVE 5922 S PRINCETON AVE | Owned by City | - - - - | B3-3 RM-5 RS-3 C1-2 M1-2 RS-3 RS-3 M1-1 RM-5 RS-3 RS-3 RS-3 RS-3 | 20 WOODLAWN 20 WASHINGTON PARK 20 ENGLEWOOD 20 ENGLEWOOD 20 ENGLEWOOD 20 ENGLEWOOD 20 ENGLEWOOD 20 WASHINGTON PARK 20 WASHINGTON PARK 20 ENGLEWOOD 20 ENGLEWOOD 20 ENGLEWOOD 20 ENGLEWOOD 20 ENGLEWOOD 20 ENGLEWOOD | Unverified | | |
| 20-22-204-004-0000 20-15-117-009-0000 20-16-1042-0000 20-16-100-026-0000 20-16-120-008-0000 20-16-200-012-0000 20-16-219-043-0000 20-16-219-043-0000 20-15-123-013-0000 20-16-400-035-0000 20-16-402-005-0000 20-16-403-0000 | 615 E 63RD ST 5743 S PRAIRIE AVE 5800 S PRINCETON AVE 5631 S HALSTED ST 5839 S HALSTED ST 5529 S STEWART AVE 6125 S STEWART AVE 6125 S STEWART AVE 5756 S PERRY AVE 5814 S CALUMET AVE 5634 S LOWE AVE 5922 S PRINCETON AVE 341 W 59TH PL 6159 S PRINCETON AVE 5945 S PRINCETON AVE | Owned by City | - - - - | B3-3 RM-5 RS-3 C1-2 M1-2 RS-3 RS-3 M1-1 RM-5 RS-3 RS-3 RS-3 RS-3 RS-3 | 20 WOODLAWN 20 WASHINGTON PARK 20 ENGLEWOOD 20 ENGLEWOOD 20 ENGLEWOOD 20 ENGLEWOOD 20 ENGLEWOOD 20 WASHINGTON PARK 20 WASHINGTON PARK 20 ENGLEWOOD | Unverified | | |
| 20-22-204-004-0000 20-15-117-009-0000 20-16-116-042-0000 20-16-100-026-0000 20-16-120-008-0000 20-16-120-008-0000 20-16-219-043-0000 20-16-219-043-0000 20-16-122-077-0000 20-16-102-077-0000 20-16-418-007-0000 20-16-418-007-0000 20-16-4107-0000 20-16-407-020-0000 20-16-407-020-0000 | 615 E 63RD ST 5743 S PRAIRIE AVE 5800 S PRINCETON AVE 5831 S HALSTED ST 5839 S HALSTED ST 5529 S STEWART AVE 6125 S STEWART AVE 5756 S PERRY AVE 5814 S CALUMET AVE 5824 S LOWE AVE 5922 S PRINCETON AVE 341 W 59TH PL 6159 S PRINCETON AVE 5945 S PRINCETON AVE 326 W 60TH PL | Owned by City | | B3-3 RM-5 RS-3 C1-2 M1-2 RS-3 RS-3 M1-1 RM-5 RS-3 RS-3 RS-3 RS-3 RS-3 RS-3 | 20 WOODLAWN 20 WASHINGTON PARK 20 ENGLEWOOD 20 ENGLEWOOD 20 ENGLEWOOD 20 ENGLEWOOD 20 ENGLEWOOD 20 WASHINGTON PARK 20 WASHINGTON PARK 20 ENGLEWOOD | Unverified | | |
| 20-22-204-004-0000 20-15-117-009-0000 20-16-110-009-0000 20-16-100-026-0000 20-16-120-008-0000 20-16-120-008-0000 20-16-219-043-0000 20-16-219-043-0000 20-16-219-043-0000 20-16-400-035-0000 20-16-400-035-0000 20-16-408-0000 20-16-418-007-0000 20-16-403-004-0000 20-16-403-004-0000 20-16-413-019-0000 | 615 E 63RD ST 5743 S PRAIRIE AVE 5800 S PRINCETON AVE 5631 S HALSTED ST 5839 S HALSTED ST 5839 S TALSMART AVE 6125 S STEWART AVE 6125 S STEWART AVE 5756 S PERRY AVE 5814 S CALUMET AVE 5634 S LOWE AVE 5922 S PRINCETON AVE 341 W 591H PL 6159 S PRINCETON AVE 5945 S PRINCETON AVE 5945 S PRINCETON AVE 5945 S PRINCETON AVE 5945 S PRINCETON AVE 5364 W 60TH PL 6110 S LANGLEY AVE | Owned by City | - - - - | B3-3 RM-5 RS-3 C1-2 RS-3 RS-3 RM-1 RM-5 RS-3 RS-3 RS-3 RS-3 RS-3 RS-3 RS-3 RS-3 | 20 WOODLAWN 20 WASHINGTON PARK 20 ENGLEWOOD 20 ENGLEWOOD 20 ENGLEWOOD 20 ENGLEWOOD 20 ENGLEWOOD 20 WASHINGTON PARK 20 WASHINGTON PARK 20 ENGLEWOOD | Unverified | | |
| 20-22-204-004-0000 20-15-117-009-0000 20-16-110-009-0000 20-16-100-026-0000 20-16-120-008-0000 20-16-120-0010 20-16-120-0010 20-16-120-0010 20-16-120-0010 20-16-120-0010 20-16-120-0010 20-16-120-0010 20-16-120-0010 20-16-400-035-0000 20-16-402-005-0000 20-16-403-004-0000 20-16-403-004-0000 20-16-413-019-00000 20-15-413-019-00000 20-15-421-031-00000 | 615 E 63RD ST 5743 S PRAIRIE AVE 5800 S PRINCETON AVE 5631 S HALSTED ST 5839 S HALSTED ST 5839 S TEWART AVE 6125 S STEWART AVE 6125 S STEWART AVE 5756 S PERRY AVE 5814 S CALUMET AVE 5634 S LOWE AVE 5922 S PRINCETON AVE 341 W 59TH PL 6159 S PRINCETON AVE 5945 S PRINCETON AVE 5945 S PRINCETON AVE 5946 S PRINCETON AVE | Owned by City | | B3-3 RM-5 RS-3 C1-2 M1-2 RS-3 RS-3 RS-3 RS-3 RS-3 RS-3 RS-3 RS-3 | 20 WOODLAWN 20 WASHINGTON PARK 20 ENGLEWOOD 20 ENGLEWOOD 20 ENGLEWOOD 20 ENGLEWOOD 20 ENGLEWOOD 20 WASHINGTON PARK 20 WASHINGTON PARK 20 WASHINGTON PARK 20 ENGLEWOOD | Unverified | | - |
| 20-22-204-004-0000 20-15-117-009-0000 20-16-116-042-0000 20-16-100-026-0000 20-16-120-008-0000 20-16-120-008-0000 20-16-415-012-0000 20-16-415-012-0000 20-16-415-012-0000 20-16-4102-097-0000 20-16-4102-095-0000 20-16-418-007-0000 20-16-418-007-0000 20-16-413-019-0000 20-15-413-019-0000 20-15-413-019-0000 20-15-413-019-0000 20-15-413-019-0000 | 615 E 63RD ST 5743 S PRAIRIE AVE 5800 S PRINCETON AVE 5631 S HALSTED ST 5839 S HALSTED ST 5529 S STEWART AVE 5125 S STEWART AVE 5756 S PERRY AVE 5814 S CALUMET AVE 5824 S LOWE AVE 5922 S PRINCETON AVE 341 W 59TH PL 6159 S PRINCETON AVE 326 W 60TH PL 6110 S LANGLEY AVE 652 E 63RD ST 330 W 59TH PL | Owned by City | | B3-3 RM-5 RS-3 C1-2 M1-2 RS-3 M1-1 RM-5 RS-3 RS-3 RS-3 RS-3 RS-3 RS-3 RS-3 RS-3 | 20 WOODLAWN 20 WASHINGTON PARK 20 ENGLEWOOD 20 ENGLEWOOD 20 ENGLEWOOD 20 ENGLEWOOD 20 ENGLEWOOD 20 WASHINGTON PARK 20 ENGLEWOOD | Unverified | | - |
| 20-22-204-004-0000 20-15-117-009-0000 20-16-116-042-0000 20-16-100-026-0000 20-16-120-008-0000 20-16-120-008-0000 20-16-415-012-0000 20-16-415-012-0000 20-16-415-012-0000 20-16-4102-097-0000 20-16-4102-095-0000 20-16-418-007-0000 20-16-418-007-0000 20-16-413-019-0000 20-15-413-019-0000 20-15-413-019-0000 20-15-413-019-0000 20-15-413-019-0000 | 615 E 63RD ST 5743 S PRAIRIE AVE 5800 S PRINCETON AVE 5631 S HALSTED ST 5839 S HALSTED ST 5839 S TEWART AVE 6125 S STEWART AVE 6125 S STEWART AVE 5756 S PERRY AVE 5814 S CALUMET AVE 5634 S LOWE AVE 5922 S PRINCETON AVE 341 W 59TH PL 6159 S PRINCETON AVE 5945 S PRINCETON AVE 5945 S PRINCETON AVE 5946 S PRINCETON AVE | Owned by City | | B3-3 RM-5 RS-3 C1-2 M1-2 RS-3 RS-3 RS-3 RS-3 RS-3 RS-3 RS-3 RS-3 | 20 WOODLAWN 20 WASHINGTON PARK 20 ENGLEWOOD 20 ENGLEWOOD 20 ENGLEWOOD 20 ENGLEWOOD 20 ENGLEWOOD 20 WASHINGTON PARK 20 WASHINGTON PARK 20 WASHINGTON PARK 20 ENGLEWOOD | Unverified | | - |
| 20-22-204-004-0000 20-15-117-009-0000 20-16-110-009-0000 20-16-100-026-0000 20-16-120-008-0000 20-16-120-008-0000 20-16-219-043-0000 20-16-219-043-0000 20-16-219-043-0000 20-16-403-0000 20-16-403-0000 20-16-403-0000 20-16-403-004-0000 20-16-431-019-0000 20-16-431-019-0000 20-15-431-019-0000 20-15-431-019-0000 20-16-431-019-0000 20-16-431-019-0000 20-16-431-019-0000 20-16-431-019-0000 20-16-431-019-0000 20-16-431-019-0000 20-16-431-019-0000 | 615 E 63RD ST 5743 S PRAIRIE AVE 5800 S PRINCETON AVE 5631 S HALSTED ST 5839 S HALSTED ST 5529 S STEWART AVE 5125 S STEWART AVE 5756 S PERRY AVE 5814 S CALUMET AVE 5824 S LOWE AVE 5922 S PRINCETON AVE 341 W 59TH PL 6159 S PRINCETON AVE 326 W 60TH PL 6110 S LANGLEY AVE 652 E 63RD ST 330 W 59TH PL | Owned by City | | B3-3 RM-5 RS-3 C1-2 M1-2 RS-3 M1-1 RM-5 RS-3 RS-3 RS-3 RS-3 RS-3 RS-3 RS-3 RS-3 | 20 WOODLAWN 20 WASHINGTON PARK 20 ENGLEWOOD 20 ENGLEWOOD 20 ENGLEWOOD 20 ENGLEWOOD 20 ENGLEWOOD 20 WASHINGTON PARK 20 ENGLEWOOD | Unverified | | - |
| 20-22-204-004-0000 20-15-117-009-0000 20-16-110-0026-0000 20-16-120-008-0000 20-16-120-008-0000 20-16-120-008-0000 20-16-129-004-0000 20-16-129-004-0000 20-16-129-004-0000 20-16-129-007-0000 20-16-102-007-0000 20-16-418-007-0000 20-16-418-007-0000 20-16-418-007-0000 20-16-407-0000 20-16-407-0000 20-16-418-0000 20-16-418-0000 20-16-418-0000 20-16-418-0000 20-16-418-0000 20-16-418-0000 20-16-418-0000 20-16-418-0000 20-16-418-0000 20-16-418-00000 20-16-418-0000 | 615 E 63RD ST 5743 S PRAIRIE AVE 5800 S PRINCETON AVE 5631 S HALSTED ST 5839 S HALSTED ST 5839 S THAWART AVE 6125 S STEWART AVE 6125 S STEWART AVE 5756 S PERRY AVE 5814 S CALUMET AVE 5634 S LOWE AVE 5922 S PRINCETON AVE 341 W 59TH P L 6159 S PRINCETON AVE 5945 S PRINCETON AVE 5945 S PRINCETON AVE 5945 S PRINCETON AVE 5945 S PRINCETON AVE 5045 C SARD ST 330 W 59TH P L 5001 S ASHLAND AVE | Owned by City | | B3-3 RM-5 RS-3 RS-3 C1-2 M1-2 RS-3 M1-1 RM-5 RS-3 RS-3 RS-3 RS-3 RS-3 RS-3 RS-3 RS-3 | 20 WOODLAWN 20 WASHINGTON PARK 20 ENGLEWOOD 20 ENGLEWOOD 20 ENGLEWOOD 20 ENGLEWOOD 20 ENGLEWOOD 20 WASHINGTON PARK 20 WASHINGTON PARK 20 ENGLEWOOD 20 WOODLAWN 20 WOODLAWN 20 ROBEWOOD 20 ENGLEWOOD 20 ENGLEWOOD | Unverified | | - |
| 20-22-204-004-0000 20-15-117-009-0000 20-16-117-009-0000 20-16-100-026-0000 20-16-120-008-0000 20-16-120-008-0000 20-16-120-008-0000 20-16-415-012-0000 20-16-415-012-0000 20-16-412-017-0000 20-16-400-035-0000 20-16-400-035-0000 20-16-418-007-0000 20-16-418-007-0000 20-16-418-007-0000 20-16-418-007-0000 20-15-413-019-0000 20-15-413-019-0000 20-15-421-031-0000 20-16-421-001-0000 20-08-124-001-0000 20-08-124-001-0000 20-08-124-001-0000 | 615 E 63RD ST 5743 S PRAIRIE AVE 5800 S PRINCETON AVE 5631 S HALSTED ST 5839 S HALSTED ST 5529 S STEWART AVE 6125 S STEWART AVE 5756 S PERRY AVE 5814 S CALUMET AVE 5824 S LOWE AVE 5922 S PRINCETON AVE 341 W 59TH PL 6159 S PRINCETON AVE 326 W 60TH PL 6110 S LANGLEY AVE 652 E 63RD ST 330 W 59TH PL 5001 S ASHLAND AVE 5049 S ASHLAND AVE 5049 S ASHLAND AVE | Owned by City | | B3-3 RM-5 RS-3 C1-2 M1-2 RS-3 RS-3 RM-1 RM-5 RS-3 RS-3 RS-3 RS-3 RS-3 RS-3 RS-3 RS-3 | 20 WOODLAWN 20 WASHINGTON PARK 20 ENGLEWOOD 20 ENGLEWOOD 20 ENGLEWOOD 20 ENGLEWOOD 20 ENGLEWOOD 20 ENGLEWOOD 20 WASHINGTON PARK 20 ENGLEWOOD 20 WOODLAWN 20 WOODLAWN 20 ENGLEWOOD 20 NEW CITY 20 NEW CITY | Unverified | | - |
| 20-22-204-004-0000 20-15-117-009-0000 20-16-110-009-0000 20-16-100-026-0000 20-16-120-008-0000 20-16-120-008-0000 20-16-219-003-0000 20-16-219-003-0000 20-16-219-003-0000 20-16-419-007-0000 20-16-400-035-0000 20-16-400-035-0000 20-16-403-004-0000 20-16-418-007-0000 20-16-431-019-0000 20-15-431-019-0000 20-15-421-031-0000 20-15-421-031-0000 20-18-421-031-0000 20-08-124-001-0000 20-08-124-001-0000 20-08-124-001-0000 20-08-125-001-0000 | 615 E 63RD ST 5743 S PRAIRIE AVE 5800 S PRINCETON AVE 5631 S HALSTED ST 5839 S HALSTED ST 5839 S THAWART AVE 6125 S STEWART AVE 6125 S STEWART AVE 6125 S STEWART AVE 5756 S PERRY AVE 5814 S CALUMET AVE 5634 S LOWE AVE 5922 S PRINCETON AVE 341 W 59TH P L 6159 S PRINCETON AVE 5945 S PRINCETON AVE 236 W 60TH P L 6110 S LANGLEY AVE 652 E 63RD ST 330 W 59TH P L 5001 S ASHLAND AVE 5049 S ASHLAND AVE 5144 W 515T ST 4951 S HALSTED ST | Owned by City | | B3-3 RM-5 RS-3 C1-2 M1-2 RS-3 RS-3 RS-3 RS-3 RS-3 RS-3 RS-3 RS-3 RS-3 RS-3 RS-3 RS-3 RS-3 RS-3 RS-3 RS-3 RS-3 RS-3 RS-3 RS-3 RS-3 RS-3 RS-3 RS-3 RS-3 RS-3 RS-3 RS-3 RS-3 RS-3 RS-3 RS-3 RS-3 RS-3 RS-3 RS-3 RS-3 RS-3 RS-3 RS-3 RS-3 RS-3 RS-3 RS-3 RS-3 RS-3 RS-3 RS-3 RS-3 RS-3 RS-3 RS-3 RS-3 RS-3 RS-3 RS-3 RS-3 RS-3 RS-3 RS-3 RS-3 RS-3 RS-3 RS-3 RS-3 RS-3 RS-3 RS-3 RS-3 RS-3 RS-3 RS-3 RS-3 RS-3 RS-3 RS-3 RS-3 RS-3 RS-3 RS-3 RS-3 RS-3 RS-3 RS-3 RS-3 RS-3 RS-3 RS-3 RS-3 RS-3 RS-3 RS-3 RS-3 RS-3 RS-3 RS-3 RS-3 RS-3 RS-3 RS-3 RS-3 RS-3 RS-3 RS-3 RS-3 RS-3 RS-3 RS-3 RS-3 RS-3 RS-3 RS-3 RS-3 RS-3 RS-3 RS-3 RS-3 RS-3 RS-3 RS-3 RS-3 RS-3 RS-3 RS-3 RS-3 RS-3 RS-3 RS-3 RS-3 RS-3 RS-3 RS-3 RS-3 RS-3 RS-3 RS-3 RS-3 RS-3 RS-3 RS-3 RS-3 RS-3 RS-3 RS-3 RS-3 RS-3 RS-3 RS-3 RS-3 RS-3 RS-3 RS-3 RS-3 RS-3 RS-3 RS-3 RS-3 RS-3 RS-3 RS-3 RS-3 RS-3 RS-3 RS-3 RS-3 RS-3 RS-3 RS-3 RS-3 RS-3 RS-3 RS-3 RS-3 RS-3 RS-3 RS-3 RS-3 RS-3 RS-3 RS-3 RS-3 RS-3 RS-3 RS-3 RS-3 RS-3 RS-3 RS-3 RS-3 RS-3 RS-3 RS-3 RS-3 RS-3 RS-3 RS-3 RS-3 RS-3 RS-3 RS-3 RS-3 RS-3 RS-3 RS-3 RS-3 RS-3 RS-3 RS-3 RS-3 RS-3 RS-3 RS-3 RS-3 RS-3 RS-3 RS-3 RS-3 RS-3 RS-3 RS-3 RS-3 RS-3 RS-3 RS-3 RS-3 RS-3 RS-3 RS-3 RS-3 RS-3 RS-3 RS-3 RS-3 RS-3 RS-3 RS-3 RS-3 RS-3 RS-3 RS-3 RS-3 RS-3 RS-3 RS-3 RS-3 RS-3 RS-3 RS-3 RS-3 RS-3 RS-3 RS-3 RS-3 RS-3 RS-3 RS-3 RS-3 RS-3 RS-3 RS-3 RS-3 RS-3 RS-3 RS-3 RS-3 RS-3 RS-3 RS-3 RS-3 RS-3 RS-3 RS-3 RS-3 RS-3 RS-3 RS-3 RS-3 RS-3 RS-3 RS-3 RS-3 RS-3 RS-3 RS-3 RS-3 RS-3 RS-3 RS-3 RS-3 RS-3 RS-3 RS-3 RS-3 RS-3 RS-3 RS-3 RS-3 RS-3 RS-3 RS-3 RS-3 RS-3 RS-3 RS-3 RS-3 RS-3 RS-3 RS-3 RS-3 RS-3 RS-3 RS-3 RS-3 RS-3 RS-3 RS-3 RS-3 RS-3 RS-3 RS-3 RS-3 RS-3 RS-3 RS-3 RS-3 RS-3 RS-3 RS-3 RS-3 RS-3 RS-3 RS-3 RS-3 RS-3 RS-3 RS-3 | 20 WOODLAWN 20 WASHINGTON PARK 20 ENGLEWOOD 20 ENGLEWOOD 20 ENGLEWOOD 20 ENGLEWOOD 20 ENGLEWOOD 20 WASHINGTON PARK 20 WASHINGTON PARK 20 ENGLEWOOD 20 WOODLAWN 20 WOODLAWN 20 WOODLAWN 20 WOODLAWN 20 ENGLEWOOD 20 NEW CITY 20 NEW CITY 20 NEW CITY | Unverified | | - |
| 20-22-204-004-0000 20-15-117-009-0000 20-16-110-0026-0000 20-16-120-008-0000 20-16-120-008-0000 20-16-120-008-0000 20-16-120-008-0000 20-16-129-043-0000 20-15-123-013-0000 20-16-129-077-0000 20-16-102-077-0000 20-16-408-007-0000 20-16-418-007-0000 20-16-418-007-0000 20-16-418-007-0000 20-16-418-007-0000 20-16-418-007-0000 20-16-418-007-0000 20-16-418-007-0000 20-16-418-009-0000 20-18-13-109-0000 20-18-13-109-0000 20-18-13-019-0000 20-18-13-019-0000 20-18-13-019-0000 20-08-124-011-0000 20-08-124-011-0000 20-08-121-041-0000 20-08-111-008-0000 20-08-111-008-0000 | 615 E 63RD ST 5743 S PRAIRIE AVE 5800 S PRINCETON AVE 5631 S HALSTED ST 5839 S HALSTED ST 5529 S STEWART AVE 6125 S STEWART AVE 5756 S PERRY AVE 5814 S CALUMET AVE 5924 S PRINCETON AVE 5922 S PRINCETON AVE 341 W 59TH PL 6139 S PRINCETON AVE 326 W 60TH PL 6110 S LANGLEY AVE 652 E 63RD ST 330 W 59TH PL 5011 S ASHLAND AVE 5049 S ASHLAND AVE 5049 S ASHLAND AVE 5049 S ASHLAND AVE 5151 W 515T ST 4951 S HALSTED ST 4951 S HALSTED ST | Owned by City | | B3-3 RM-5 RS-3 C1-2 M1-2 RS-3 RS-3 RM-1 RM-5 RS-3 RS-3 RS-3 RS-3 RS-3 RS-3 RS-3 RS-3 | 20 WOODLAWN 20 WASHINGTON PARK 20 ENGLEWOOD 20 NEW CITY 20 NEW CITY 20 NEW CITY 20 NEW CITY | Unverified | | - |
| 20-22-204-004-0000 20-15-117-009-0000 20-16-117-009-0000 20-16-100-026-0000 20-16-120-008-0000 20-16-120-008-0000 20-16-129-004-0000 20-16-415-012-0000 20-16-415-012-0000 20-16-412-017-0000 20-16-4102-077-0000 20-16-4102-005-0000 20-16-418-007-0000 20-16-418-007-0000 20-16-418-007-0000 20-16-418-007-0000 20-15-413-019-0000 20-15-413-019-0000 20-15-421-031-0000 20-16-421-001-0000 20-08-124-001-0000 20-08-125-041-0000 20-08-125-041-0000 20-08-110-08-0000 20-08-110-06-0000 20-08-110-06-0000 20-08-110-06-0000 | 615 E 63RD ST 5743 S PRAIRIE AVE 5800 S PRINCETON AVE 5631 S HALSTED ST 5839 S HALSTED ST 5839 S TEWART AVE 6125 S STEWART AVE 5756 S PERRY AVE 5814 S CALUMET AVE 5834 S LOWE AVE 5922 S PRINCETON AVE 341 W 59TH PL 6159 S PRINCETON AVE 346 W 60TH PL 6110 S LANGLEY AVE 652 E 63RD ST 330 W 59TH PL 5001 S ASHLAND AVE 5049 S ASHLAND AVE 5049 S ASHLAND AVE 1514 W 515T ST 4951 S HALSTED ST 4952 S LOOMIS BLVD | Owned by City | | B3-3 RM-5 RS-3 C1-2 M1-2 RS-3 RS-3 RM-1 RM-5 RS-3 RS-3 RS-3 RS-3 RS-3 RS-3 RS-3 RS-3 | 20 WOODLAWN 20 WASHINGTON PARK 20 ENGLEWOOD 20 ENGLEWOOD 20 ENGLEWOOD 20 ENGLEWOOD 20 ENGLEWOOD 20 ENGLEWOOD 20 WASHINGTON PARK 20 ENGLEWOOD 20 WOODLAWN 20 WOODLAWN 20 WOODLAWN 20 WOODLAWN 20 WOODLAWN 20 ENGLEWOOD 20 NEW CITY 20 NEW CITY 20 NEW CITY 20 NEW CITY | Unverified | | - |
| 20-22-204-004-0000 20-15-117-009-0000 20-16-1107-009-0000 20-16-100-026-0000 20-16-120-008-0000 20-16-120-008-0000 20-16-120-008-0000 20-16-219-043-0000 20-16-219-043-0000 20-16-219-043-0000 20-16-400-035-0000 20-16-400-035-0000 20-16-403-004-0000 20-16-438-004-0000 20-16-438-004-0000 20-16-431-019-0000 20-15-421-031-0000 20-15-421-031-0000 20-16-407-0000 20-16-407-0000 20-16-407-0000 20-16-407-0000 20-16-407-0000 20-16-407-0000 20-16-407-0000 20-16-407-0000 20-16-407-0000 20-16-407-0000 20-16-407-0000 20-16-407-0000 20-16-407-0000 20-16-407-0000 20-16-407-0000 20-16-407-0000 20-16-407-0000 20-16-407-0000 20-16-407-0000 20-16-407-0000 20-16-407-0000 20-16-407-0000 20-16-407-0000 20-16-407-0000 | 615 E 63RD ST 5743 S PRAIRIE AVE 5800 S PRINCETON AVE 5631 S HALSTED ST 5839 S HALSTED ST 5839 S THAWART AVE 6125 S STEWART AVE 6125 S STEWART AVE 6125 S STEWART AVE 5756 S PERRY AVE 5844 S CALUMET AVE 5634 S LOWE AVE 5992 S PRINCETON AVE 391 W 5911 P L 6159 S PRINCETON AVE 3945 S PRINCETON AVE 326 W 6071 P L 6110 S LANGLEY AVE 652 E 63RD ST 330 W 5911 P L 5001 S ASHLAND AVE 5049 S ASHLAND AVE 5144 W 515T ST 4951 S HALSTED ST 4952 S LOOMIS BLVD 4757 S THROOP ST | Owned by City | | B3-3 RM-5 RS-3 C1-2 M1-2 RS-3 RS-3 RS-3 RS-3 RS-3 RS-3 RS-3 RS-3 RS-3 RS-3 RS-3 RS-3 RS-3 RS-3 RS-3 RS-3 RS-3 RS-3 RS-3 RS-3 RS-3 RS-3 RS-3 RS-3 RS-3 RS-3 RS-3 RS-3 RS-3 RS-3 RS-3 RS-3 RS-3 RS-3 RS-3 RS-3 RS-3 RS-3 RS-3 RS-3 RS-3 RS-3 RS-3 RS-3 RS-3 RS-3 RS-3 RS-3 RS-3 RS-3 RS-3 RS-3 RS-3 RS-3 RS-3 RS-3 RS-3 RS-3 RS-3 RS-3 RS-3 RS-3 RS-3 RS-3 RS-3 RS-3 RS-3 RS-3 RS-3 RS-3 RS-3 RS-3 RS-3 RS-3 RS-3 RS-3 RS-3 RS-3 RS-3 RS-3 RS-3 RS-3 RS-3 RS-3 RS-3 RS-3 RS-3 RS-3 RS-3 RS-3 RS-3 RS-3 RS-3 RS-3 RS-3 RS-3 RS-3 RS-3 RS-3 RS-3 RS-3 RS-3 RS-3 RS-3 RS-3 RS-3 RS-3 RS-3 RS-3 RS-3 RS-3 RS-3 RS-3 RS-3 RS-3 RS-3 RS-3 RS-3 RS-3 RS-3 RS-3 RS-3 RS-3 RS-3 RS-3 RS-3 RS-3 RS-3 RS-3 RS-3 RS-3 RS-3 RS-3 RS-3 RS-3 RS-3 RS-3 RS-3 RS-3 RS-3 RS-3 RS-3 RS-3 RS-3 RS-3 RS-3 RS-3 RS-3 RS-3 RS-3 RS-3 RS-3 RS-3 RS-3 RS-3 RS-3 RS-3 RS-3 RS-3 RS-3 RS-3 RS-3 RS-3 RS-3 RS-3 RS-3 RS-3 RS-3 RS-3 RS-3 RS-3 RS-3 RS-3 RS-3 RS-3 RS-3 RS-3 RS-3 RS-3 RS-3 RS-3 RS-3 RS-3 RS-3 RS-3 RS-3 RS-3 RS-3 RS-3 RS-3 RS-3 RS-3 RS-3 RS-3 RS-3 RS-3 RS-3 RS-3 RS-3 RS-3 RS-3 RS-3 RS-3 RS-3 RS-3 RS-3 RS-3 RS-3 RS-3 RS-3 RS-3 RS-3 RS-3 RS-3 RS-3 RS-3 RS-3 RS-3 RS-3 RS-3 RS-3 RS-3 RS-3 RS-3 RS-3 RS-3 RS-3 RS-3 RS-3 RS-3 RS-3 RS-3 RS-3 RS-3 RS-3 RS-3 RS-3 RS-3 RS-3 RS-3 RS-3 RS-3 RS-3 RS-3 RS-3 RS-3 RS-3 RS-3 RS-3 RS-3 RS-3 RS-3 RS-3 RS-3 RS-3 RS-3 RS-3 RS-3 RS-3 RS-3 RS-3 RS-3 RS-3 RS-3 RS-3 RS-3 RS-3 RS-3 RS-3 RS-3 RS-3 RS-3 RS-3 RS-3 RS-3 RS-3 RS-3 RS-3 RS-3 RS-3 RS-3 RS-3 RS-3 RS-3 RS-3 RS-3 RS-3 RS-3 RS-3 RS-3 RS-3 RS-3 RS-3 RS-3 RS-3 RS-3 RS-3 RS-3 RS-3 RS-3 RS-3 RS-3 RS-3 RS-3 RS-3 RS-3 RS-3 RS-3 RS-3 RS-3 RS-3 RS-3 RS-3 RS-3 RS-3 RS-3 RS-3 RS-3 RS-3 RS-3 RS-3 RS-3 RS-3 RS-3 RS-3 RS-3 RS-3 RS-3 RS-3 RS-3 RS-3 RS-3 RS-3 RS-3 RS-3 RS-3 | 20 WOODLAWN 20 WASHINGTON PARK 20 ENGLEWOOD 20 ENGLEWOOD 20 ENGLEWOOD 20 ENGLEWOOD 20 ENGLEWOOD 20 WASHINGTON PARK 20 WASHINGTON PARK 20 ENGLEWOOD 20 WOODLAWN 20 WOODLAWN 20 WOODLAWN 20 WOODLAWN 20 POOLOWING 20 ENGLEWOOD 20 NEW CITY | Unverified | | - |
| 20-22-204-004-0000 20-15-117-009-0000 20-16-1107-009-0000 20-16-100-026-0000 20-16-120-008-0000 20-16-120-008-0000 20-16-120-008-0000 20-16-219-043-0000 20-16-219-043-0000 20-16-219-043-0000 20-16-400-035-0000 20-16-400-035-0000 20-16-403-004-0000 20-16-438-004-0000 20-16-438-004-0000 20-16-431-019-0000 20-15-421-031-0000 20-15-421-031-0000 20-16-407-0000 20-16-407-0000 20-16-407-0000 20-16-407-0000 20-16-407-0000 20-16-407-0000 20-16-407-0000 20-16-407-0000 20-16-407-0000 20-16-407-0000 20-16-407-0000 20-16-407-0000 20-16-407-0000 20-16-407-0000 20-16-407-0000 20-16-407-0000 20-16-407-0000 20-16-407-0000 20-16-407-0000 20-16-407-0000 20-16-407-0000 20-16-407-0000 20-16-407-0000 20-16-407-0000 | 615 E 63RD ST 5743 S PRAIRIE AVE 5800 S PRINCETON AVE 5631 S HALSTED ST 5839 S HALSTED ST 5839 S TEWART AVE 6125 S STEWART AVE 5756 S PERRY AVE 5814 S CALUMET AVE 5834 S LOWE AVE 5922 S PRINCETON AVE 341 W 59TH PL 6159 S PRINCETON AVE 346 W 60TH PL 6110 S LANGLEY AVE 652 E 63RD ST 330 W 59TH PL 5001 S ASHLAND AVE 5049 S ASHLAND AVE 5049 S ASHLAND AVE 1514 W 515T ST 4951 S HALSTED ST 4952 S LOOMIS BLVD | Owned by City | | B3-3 RM-5 RS-3 C1-2 M1-2 RS-3 RS-3 RM-1 RM-5 RS-3 RS-3 RS-3 RS-3 RS-3 RS-3 RS-3 RS-3 | 20 WOODLAWN 20 WASHINGTON PARK 20 ENGLEWOOD 20 ENGLEWOOD 20 ENGLEWOOD 20 ENGLEWOOD 20 ENGLEWOOD 20 ENGLEWOOD 20 WASHINGTON PARK 20 ENGLEWOOD 20 WOODLAWN 20 WOODLAWN 20 WOODLAWN 20 WOODLAWN 20 WOODLAWN 20 ENGLEWOOD 20 NEW CITY 20 NEW CITY 20 NEW CITY 20 NEW CITY | Unverified | | - |
| 20-22-204-004-0000 20-15-117-009-0000 20-16-110-0026-0000 20-16-100-026-0000 20-16-120-008-0000 20-16-120-008-0000 20-16-120-008-0000 20-16-415-012-0000 20-16-415-012-0000 20-16-129-043-0000 20-16-129-043-0000 20-16-102-077-0000 20-16-418-007-0000 20-16-418-007-0000 20-16-418-007-0000 20-16-418-007-0000 20-16-418-007-0000 20-16-418-007-0000 20-16-418-007-0000 20-16-418-007-0000 20-16-418-001-0000 20-16-400-019-0000 20-16-400-019-0000 20-08-124-001-0000 20-08-124-001-0000 20-08-121-046-0000 20-08-121-046-0000 20-08-111-008-0000 20-08-111-008-0000 20-08-110-001-0000 20-08-110-001-0000 20-08-106-042-0000 20-08-106-042-0000 20-08-106-042-0000 20-08-106-042-0000 20-08-106-042-0000 20-08-106-042-0000 20-08-106-042-0000 20-08-106-042-0000 20-08-106-042-0000 20-08-106-042-0000 | 615 E 63RD ST 5743 S PRAIRIE AVE 5800 S PRINCETON AVE 5631 S HALSTED ST 5839 S HALSTED ST 5839 S THAWART AVE 6125 S STEWART AVE 6125 S STEWART AVE 6125 S STEWART AVE 5756 S PERRY AVE 5844 S CALUMET AVE 5634 S LOWE AVE 5992 S PRINCETON AVE 391 W 5911 P L 6159 S PRINCETON AVE 3945 S PRINCETON AVE 326 W 6071 P L 6110 S LANGLEY AVE 652 E 63RD ST 330 W 5911 P L 5001 S ASHLAND AVE 5049 S ASHLAND AVE 5144 W 515T ST 4951 S HALSTED ST 4952 S LOOMIS BLVD 4757 S THROOP ST | Owned by City | | B3-3 RM-5 RS-3 C1-2 M1-2 RS-3 RS-3 RS-3 RS-3 RS-3 RS-3 RS-3 RS-3 RS-3 RS-3 RS-3 RS-3 RS-3 RS-3 RS-3 RS-3 RS-3 RS-3 RS-3 RS-3 RS-3 RS-3 RS-3 RS-3 RS-3 RS-3 RS-3 RS-3 RS-3 RS-3 RS-3 RS-3 RS-3 RS-3 RS-3 RS-3 RS-3 RS-3 RS-3 RS-3 RS-3 RS-3 RS-3 RS-3 RS-3 RS-3 RS-3 RS-3 RS-3 RS-3 RS-3 RS-3 RS-3 RS-3 RS-3 RS-3 RS-3 RS-3 RS-3 RS-3 RS-3 RS-3 RS-3 RS-3 RS-3 RS-3 RS-3 RS-3 RS-3 RS-3 RS-3 RS-3 RS-3 RS-3 RS-3 RS-3 RS-3 RS-3 RS-3 RS-3 RS-3 RS-3 RS-3 RS-3 RS-3 RS-3 RS-3 RS-3 RS-3 RS-3 RS-3 RS-3 RS-3 RS-3 RS-3 RS-3 RS-3 RS-3 RS-3 RS-3 RS-3 RS-3 RS-3 RS-3 RS-3 RS-3 RS-3 RS-3 RS-3 RS-3 RS-3 RS-3 RS-3 RS-3 RS-3 RS-3 RS-3 RS-3 RS-3 RS-3 RS-3 RS-3 RS-3 RS-3 RS-3 RS-3 RS-3 RS-3 RS-3 RS-3 RS-3 RS-3 RS-3 RS-3 RS-3 RS-3 RS-3 RS-3 RS-3 RS-3 RS-3 RS-3 RS-3 RS-3 RS-3 RS-3 RS-3 RS-3 RS-3 RS-3 RS-3 RS-3 RS-3 RS-3 RS-3 RS-3 RS-3 RS-3 RS-3 RS-3 RS-3 RS-3 RS-3 RS-3 RS-3 RS-3 RS-3 RS-3 RS-3 RS-3 RS-3 RS-3 RS-3 RS-3 RS-3 RS-3 RS-3 RS-3 RS-3 RS-3 RS-3 RS-3 RS-3 RS-3 RS-3 RS-3 RS-3 RS-3 RS-3 RS-3 RS-3 RS-3 RS-3 RS-3 RS-3 RS-3 RS-3 RS-3 RS-3 RS-3 RS-3 RS-3 RS-3 RS-3 RS-3 RS-3 RS-3 RS-3 RS-3 RS-3 RS-3 RS-3 RS-3 RS-3 RS-3 RS-3 RS-3 RS-3 RS-3 RS-3 RS-3 RS-3 RS-3 RS-3 RS-3 RS-3 RS-3 RS-3 RS-3 RS-3 RS-3 RS-3 RS-3 RS-3 RS-3 RS-3 RS-3 RS-3 RS-3 RS-3 RS-3 RS-3 RS-3 RS-3 RS-3 RS-3 RS-3 RS-3 RS-3 RS-3 RS-3 RS-3 RS-3 RS-3 RS-3 RS-3 RS-3 RS-3 RS-3 RS-3 RS-3 RS-3 RS-3 RS-3 RS-3 RS-3 RS-3 RS-3 RS-3 RS-3 RS-3 RS-3 RS-3 RS-3 RS-3 RS-3 RS-3 RS-3 RS-3 RS-3 RS-3 RS-3 RS-3 RS-3 RS-3 RS-3 RS-3 RS-3 RS-3 RS-3 RS-3 RS-3 RS-3 RS-3 RS-3 RS-3 RS-3 RS-3 RS-3 RS-3 RS-3 RS-3 RS-3 RS-3 RS-3 RS-3 RS-3 RS-3 RS-3 RS-3 RS-3 RS-3 RS-3 RS-3 RS-3 RS-3 RS-3 RS-3 RS-3 RS-3 RS-3 RS-3 RS-3 RS-3 RS-3 RS-3 RS-3 RS-3 RS-3 RS-3 RS-3 RS-3 RS-3 RS-3 RS-3 RS-3 | 20 WOODLAWN 20 WASHINGTON PARK 20 ENGLEWOOD 20 ENGLEWOOD 20 ENGLEWOOD 20 ENGLEWOOD 20 ENGLEWOOD 20 WASHINGTON PARK 20 WASHINGTON PARK 20 ENGLEWOOD 20 WOODLAWN 20 WOODLAWN 20 WOODLAWN 20 WOODLAWN 20 POOLOWING 20 ENGLEWOOD 20 NEW CITY | Unverified | | - |
| 20-22-204-004-0000 20-15-117-009-0000 20-16-116-042-0000 20-16-100-026-0000 20-16-120-008-0000 20-16-120-008-0000 20-16-120-008-0000 20-16-120-011-0000 20-16-121-0010 20-16-102-017-0000 20-16-102-017-0000 20-16-102-017-0000 20-16-400-035-0000 20-16-418-007-0000 20-16-418-007-0000 20-16-418-007-0000 20-15-413-019-0000 20-15-413-019-0000 20-15-421-031-0000 20-16-400-019-0000 20-08-124-001-0000 20-08-124-001-0000 20-08-124-001-0000 20-08-121-046-0000 20-08-131-008-0000 20-08-131-008-0000 20-08-131-008-0000 20-08-131-0010000 20-08-131-0010000 20-08-131-0010000 20-08-131-0010000 20-08-131-0010000 20-08-131-0010000 20-08-131-0010000 20-08-131-0010000 20-08-131-0010000 20-08-131-0010000 20-08-131-0010000 20-08-131-0010000 | 615 E 63RD ST 5743 S PRAIRIE AVE 5800 S PRINCETON AVE 5831 S HALSTED ST 5839 S HALSTED ST 5529 S STEWART AVE 6125 S STEWART AVE 5756 S PERRY AVE 5814 S CALUMET AVE 5924 S PRINCETON AVE 5922 S PRINCETON AVE 5924 S PRINCETON AVE 341 W 59TH PL 6139 S PRINCETON AVE 326 W 60TH PL 6110 S LANGLEY AVE 626 E 63RD ST 330 W 59TH PL 5010 S ASHLAND AVE 5049 S ASHLAND BALSTED ST 4952 S LOOMIS BILD 4757 S THROOP ST 1222 W 52ND ST 5221 S ABERDEEN ST | Owned by City | | B3-3 RM-5 RS-3 C1-2 M1-2 RS-3 RS-3 RM-1 RM-5 RS-3 RS-3 RS-3 RS-3 RS-3 RS-3 RS-3 RS-3 | 20 WOODLAWN 20 WASHINGTON PARK 20 ENGLEWOOD 20 WOODLAWN 20 ENGLEWOOD 20 NEW CITY | Unverified | | - |
| 20-22-204-004-0000 20-15-117-009-0000 20-16-1107-009-0000 20-16-100-026-0000 20-16-120-008-0000 20-16-120-008-0000 20-16-120-008-0000 20-16-219-043-0000 20-16-219-043-0000 20-16-219-043-0000 20-16-400-035-0000 20-16-400-035-0000 20-16-403-004-0000 20-16-433-004-0000 20-16-433-004-0000 20-16-433-004-0000 20-15-431-019-0000 20-15-421-031-0000 20-15-421-031-0000 20-15-421-031-0000 20-08-124-001-0000 20-08-124-001-0000 20-08-124-001-0000 20-08-124-001-0000 20-08-124-001-0000 20-08-124-001-0000 20-08-110-08-105-08-105-0000 20-08-110-08-105-0000 20-08-110-0000 20-08-110-00000 20-08-110-00000 20-08-110-0000000 20-08-110-009-0000 20-08-110-009-0000 20-08-110-009-0000 20-08-110-009-0000 20-08-110-009-0000 20-08-110-009-0000 20-08-110-009-0000 20-08-110-009-0000 20-08-110-002-0000 | 615 E 63RD ST 5743 S PRAIRIE AVE 5800 S PRINCETON AVE 5631 S HALSTED ST 5839 S HALSTED ST 5839 S HALSTED ST 5839 S FLAWART AVE 6125 S STEWART AVE 6125 S STEWART AVE 6125 S STEWART AVE 5756 S PERRY AVE 8814 S CALUMET AVE 5634 S LOWE AVE 5932 S PRINCETON AVE 341 W S9TH P L 6159 S PRINCETON AVE 3945 S PRINCETON AVE 3945 S PRINCETON AVE 5945 S PRINCETON AVE 632 E 63RD ST 330 W 59TH P L 6110 S LANGLEY AVE 652 E 63RD ST 330 W 59TH P L 5001 S ASHLAND AVE 5049 S ASHLAND AVE 5131 W 515T ST 4951 S HALSTED ST 4952 S LOOMIS BLVD 4757 S THROOP ST 1222 W 52ND ST 5221 S ABERDEEN ST 5221 S ABERDEEN ST 5221 S ABERDEEN ST 5325 S S MAY ST | Owned by City | | B3-3 RM-5 RS-3 C1-2 M1-2 RS-3 RS-3 RS-3 RS-3 RS-3 RS-3 RS-3 RS-3 RS-3 RS-3 RS-3 RS-3 RS-3 RS-3 RS-3 RS-3 RS-3 RS-3 RS-3 RS-3 RS-3 RS-3 RS-3 RS-3 RS-3 RS-3 RS-3 RS-3 RS-3 RS-3 RS-3 RS-3 RS-3 RS-3 RS-3 RS-3 RS-3 RS-3 RS-3 RS-3 RS-3 RS-3 RS-3 RS-3 RS-3 RS-3 RS-3 RS-3 RS-3 RS-3 RS-3 RS-3 RS-3 RS-3 RS-3 RS-3 RS-3 RS-3 RS-3 RS-3 RS-3 RS-3 RS-3 RS-3 RS-3 RS-3 RS-3 RS-3 RS-3 RS-3 RS-3 RS-3 RS-3 RS-3 RS-3 RS-3 RS-3 RS-3 RS-3 RS-3 RS-3 RS-3 RS-3 RS-3 RS-3 RS-3 RS-3 RS-3 RS-3 RS-3 RS-3 RS-3 RS-3 RS-3 RS-3 RS-3 RS-3 RS-3 RS-3 RS-3 RS-3 RS-3 RS-3 RS-3 RS-3 RS-3 RS-3 RS-3 RS-3 RS-3 RS-3 RS-3 RS-3 RS-3 RS-3 RS-3 RS-3 RS-3 RS-3 RS-3 RS-3 RS-3 RS-3 RS-3 RS-3 RS-3 RS-3 RS-3 RS-3 RS-3 RS-3 RS-3 RS-3 RS-3 RS-3 RS-3 RS-3 RS-3 RS-3 RS-3 RS-3 RS-3 RS-3 RS-3 RS-3 RS-3 RS-3 RS-3 RS-3 RS-3 RS-3 RS-3 RS-3 RS-3 RS-3 RS-3 RS-3 RS-3 RS-3 RS-3 RS-3 RS-3 RS-3 RS-3 RS-3 RS-3 RS-3 RS-3 RS-3 RS-3 RS-3 RS-3 RS-3 RS-3 RS-3 RS-3 RS-3 RS-3 RS-3 RS-3 RS-3 RS-3 RS-3 RS-3 RS-3 RS-3 RS-3 RS-3 RS-3 RS-3 RS-3 RS-3 RS-3 RS-3 RS-3 RS-3 RS-3 RS-3 RS-3 RS-3 RS-3 RS-3 RS-3 RS-3 RS-3 RS-3 RS-3 RS-3 RS-3 RS-3 RS-3 RS-3 RS-3 RS-3 RS-3 RS-3 RS-3 RS-3 RS-3 RS-3 RS-3 RS-3 RS-3 RS-3 RS-3 RS-3 RS-3 RS-3 RS-3 RS-3 RS-3 RS-3 RS-3 RS-3 RS-3 RS-3 RS-3 RS-3 RS-3 RS-3 RS-3 RS-3 RS-3 RS-3 RS-3 RS-3 RS-3 RS-3 RS-3 RS-3 RS-3 RS-3 RS-3 RS-3 RS-3 RS-3 RS-3 RS-3 RS-3 RS-3 RS-3 RS-3 RS-3 RS-3 RS-3 RS-3 RS-3 RS-3 RS-3 RS-3 RS-3 RS-3 RS-3 RS-3 RS-3 RS-3 RS-3 RS-3 RS-3 RS-3 RS-3 RS-3 RS-3 RS-3 RS-3 RS-3 RS-3 RS-3 RS-3 RS-3 RS-3 RS-3 RS-3 RS-3 RS-3 RS-3 RS-3 RS-3 RS-3 RS-3 RS-3 RS-3 RS-3 RS-3 RS-3 RS-3 RS-3 RS-3 RS-3 RS-3 RS-3 RS-3 RS-3 RS-3 RS-3 RS-3 RS-3 RS-3 RS-3 RS-3 RS-3 RS-3 RS-3 RS-3 RS-3 RS-3 RS-3 RS-3 RS-3 RS-3 RS-3 RS-3 RS-3 RS-3 RS-3 RS-3 | 20 WOODLAWN 20 WASHINGTON PARK 20 ENGLEWOOD 20 ENGLEWOOD 20 ENGLEWOOD 20 ENGLEWOOD 20 ENGLEWOOD 20 WASHINGTON PARK 20 WASHINGTON PARK 20 ENGLEWOOD 20 WOODLAWN 20 WOODLAWN 20 WOODLAWN 20 WOODLAWN 20 NEW CITY | Unverified | | - |
| 20-22-204-004-0000 20-15-117-009-0000 20-16-110-0026-0000 20-16-100-026-0000 20-16-120-008-0000 20-16-120-008-0000 20-16-120-008-0000 20-16-415-012-0000 20-16-415-012-0000 20-16-129-043-0000 20-16-129-043-0000 20-16-129-077-0000 20-16-407-005-0000 20-16-418-007-0000 20-16-418-007-0000 20-16-418-007-0000 20-16-418-007-0000 20-16-418-007-0000 20-16-418-007-0000 20-16-418-007-0000 20-16-418-007-0000 20-16-418-007-0000 20-16-418-001-0000 20-16-418-001-0000 20-16-418-001-0000 20-16-418-001-0000 20-11-008-0000 20-11-008-0000 20-08-112-046-0000 20-08-110-099-0000 20-08-411-0021-0000 20-08-411-0021-0000 20-08-411-0021-0000 20-08-411-0021-0000 20-08-411-0021-0000 20-08-411-0021-0000 20-08-411-0021-0000 20-08-411-0021-0000 20-08-411-0021-0000 20-08-411-0021-0000 20-18-308-015-0000 | 615 E 63RD ST 5743 S PRAIRIE AVE 5800 S PRINCETON AVE 5831 S HALSTED ST 5839 S HALSTED ST 5529 S STEWART AVE 6125 S STEWART AVE 5756 S PERRY AVE 5814 S CALUMET AVE 5824 S LOWE AVE 5922 S PRINCETON AVE 5934 I LOWE AVE 5922 S PRINCETON AVE 341 W 59TH PL 6139 S PRINCETON AVE 326 W 60TH PL 6110 S LANGLEY AVE 625 E 58RD ST 330 W 59TH PL 5001 S ASHLAND AVE 5049 S ASHLAND AVE 5049 S ASHLAND AVE 5049 S ASHLAND AVE 5151 W 515T ST 4951 S HALSTED ST 4951 S THROOP ST 1222 W 52ND ST 5221 S ABERDEEN ST 5222 S SANGAMON ST 5355 S AMAY ST 6038 S INDIANA AVE | Owned by City | | B3-3 RM-5 RS-3 C1-2 M1-2 RS-3 RS-3 RS-3 RS-3 RS-3 RS-3 RS-3 RS-3 RS-3 RS-3 RS-3 RS-3 RS-3 RS-3 RS-3 RS-3 RS-3 RS-3 RS-3 RS-3 RS-3 RS-3 RS-3 RS-3 RS-3 RS-3 RS-3 RS-3 RS-3 RS-3 RS-3 RS-3 RS-3 RS-3 RS-3 RS-3 RS-3 RS-3 RS-3 RS-3 RS-3 RS-3 RS-3 RS-3 RS-3 RS-3 RS-3 RS-3 RS-3 RS-3 RS-3 RS-3 RS-3 RS-3 RS-3 RS-3 RS-3 RS-3 RS-3 RS-3 RS-3 RS-3 RS-3 RS-3 RS-3 RS-3 RS-3 RS-3 RS-3 RS-3 RS-3 RS-3 RS-3 RS-3 RS-3 RS-3 RS-3 RS-3 RS-3 RS-3 RS-3 RS-3 RS-3 RS-3 RS-3 RS-3 RS-3 RS-3 RS-3 RS-3 RS-3 RS-3 RS-3 RS-3 RS-3 RS-3 RS-3 RS-3 RS-3 RS-3 RS-3 RS-3 RS-3 RS-3 RS-3 RS-3 RS-3 RS-3 RS-3 RS-3 RS-3 RS-3 RS-3 RS-3 RS-3 RS-3 RS-3 RS-3 RS-3 RS-3 RS-3 RS-3 RS-3 RS-3 RS-3 RS-3 RS-3 RS-3 RS-3 RS-3 RS-3 RS-3 RS-3 RS-3 RS-3 RS-3 RS-3 RS-3 RS-3 RS-3 RS-3 RS-3 RS-3 RS-3 RS-3 RS-3 RS-3 RS-3 RS-3 RS-3 RS-3 RS-3 RS-3 RS-3 RS-3 RS-3 RS-3 RS-3 RS-3 RS-3 RS-3 RS-3 RS-3 RS-3 RS-3 RS-3 RS-3 RS-3 RS-3 RS-3 RS-3 RS-3 RS-3 RS-3 RS-3 RS-3 RS-3 RS-3 RS-3 RS-3 RS-3 RS-3 RS-3 RS-3 RS-3 RS-3 RS-3 RS-3 RS-3 RS-3 RS-3 RS-3 RS-3 RS-3 RS-3 RS-3 RS-3 RS-3 RS-3 RS-3 RS-3 RS-3 RS-3 RS-3 RS-3 RS-3 RS-3 RS-3 RS-3 RS-3 RS-3 RS-3 RS-3 RS-3 RS-3 RS-3 RS-3 RS-3 RS-3 RS-3 RS-3 RS-3 RS-3 RS-3 RS-3 RS-3 RS-3 RS-3 RS-3 RS-3 RS-3 RS-3 RS-3 RS-3 RS-3 RS-3 RS-3 RS-3 RS-3 RS-3 RS-3 RS-3 RS-3 RS-3 RS-3 RS-3 RS-3 RS-3 RS-3 RS-3 RS-3 RS-3 RS-3 RS-3 RS-3 RS-3 RS-3 RS-3 RS-3 RS-3 RS-3 RS-3 RS-3 RS-3 RS-3 RS-3 RS-3 RS-3 RS-3 RS-3 RS-3 RS-3 RS-3 RS-3 RS-3 RS-3 RS-3 RS-3 RS-3 RS-3 RS-3 RS-3 RS-3 RS-3 RS-3 RS-3 RS-3 RS-3 RS-3 RS-3 RS-3 RS-3 RS-3 RS-3 RS-3 RS-3 RS-3 RS-3 RS-3 RS-3 RS-3 RS-3 RS-3 RS-3 RS-3 RS-3 RS-3 RS-3 RS-3 RS-3 RS-3 RS-3 RS-3 RS-3 RS-3 RS-3 RS-3 RS-3 RS-3 RS-3 RS-3 RS-3 RS-3 RS-3 RS-3 RS-3 RS-3 RS-3 RS-3 RS-3 RS-3 RS-3 RS-3 RS-3 RS-3 RS-3 | 20 WOODLAWN 20 WASHINSTON PARK 20 ENGLEWOOD 20 ENGLEWOOD 20 ENGLEWOOD 20 ENGLEWOOD 20 ENGLEWOOD 20 ENGLEWOOD 20 WASHINGTON PARK 20 WASHINGTON PARK 20 ENGLEWOOD 20 WOODLAWN 20 WOODLAWN 20 WOODLAWN 20 WOODLAWN 20 ENGLEWOOD 20 NEW CITY | Unverified | | - |
| 20-22-204-004-0000 20-15-117-009-0000 20-16-117-009-0000 20-16-100-026-0000 20-16-100-026-0000 20-16-120-008-0000 20-16-120-008-0000 20-16-415-012-0000 20-16-415-012-0000 20-16-415-012-0000 20-16-400-035-0000 20-16-400-035-0000 20-16-418-007-0000 20-16-418-007-0000 20-16-418-007-0000 20-16-418-007-0000 20-15-413-019-0000 20-15-421-031-0000 20-15-421-031-0000 20-08-124-001-0000 20-08-124-001-0000 20-08-124-001-0000 20-08-121-046-0000 20-08-131-040000 20-08-131-0000 20-08-131-0000 20-08-131-0000 20-08-131-0000 20-08-131-0000 20-08-131-0000 20-08-131-0000 20-08-141-0010000 20-08-141-0010000 20-08-141-0010000 20-08-141-0010000 20-08-141-0010000 20-08-141-0010000 20-08-141-00100000 20-08-141-00100000 20-08-141-001000000 20-08-141-0011-00000 20-08-141-0011-0000000 20-08-141-0011-00000 | 615 E 63RD ST 5743 S PRAIRIE AVE 5800 S PRINCETON AVE 5631 S HALSTED ST 5839 S HALSTED ST 5839 S HALSTED ST 5529 S STEWART AVE 6125 S STEWART AVE 5756 S PERRY AVE 5814 S CALUMET AVE 5814 S CALUMET AVE 5834 S LOWE AVE 5922 S PRINCETON AVE 341 W 59TH PL 6159 S PRINCETON AVE 346 W 60TH PL 6110 S LANGLEY AVE 652 E 63RD ST 330 W 59TH PL 5001 S ASHLAND AVE 5049 S ASHLAND AVE 5049 S ASHLAND AVE 51514 W 515T ST 4951 S HALSTED ST 4951 S HALSTED ST 4952 S LOOMIS BLVD 4757 S THROOP ST 1222 W 52ND ST 5221 S ABERDEEN ST 5202 S SANGAMON ST 5355 S MAY ST 6038 S INDIANA AVE 831 W 53RD PL | Owned by City | | B3-3 RM-5 RS-3 C1-2 M1-2 RS-3 RS-3 RS-3 RS-3 RS-3 RS-3 RS-3 RS-3 | 20 WOODLAWN 20 WASHINGTON PARK 20 ENGLEWOOD 20 ENGLEWOOD 20 ENGLEWOOD 20 ENGLEWOOD 20 ENGLEWOOD 20 ENGLEWOOD 20 WASHINGTON PARK 20 ENGLEWOOD 20 NEW CITY | Unverified | | - |
| 20-22-204-004-0000 20-15-117-009-0000 20-16-1107-009-0000 20-16-100-026-0000 20-16-120-008-0000 20-16-120-008-0000 20-16-120-008-0000 20-16-219-043-0000 20-16-219-043-0000 20-16-219-043-0000 20-16-400-035-0000 20-16-400-035-0000 20-16-403-000-0000 20-16-403-004-0000 20-16-433-004-0000 20-16-433-004-0000 20-15-431-019-0000 20-15-421-031-0000 20-15-421-031-0000 20-15-421-031-0000 20-08-124-001-0000 20-08-124-001-0000 20-08-124-001-0000 20-08-124-001-0000 20-08-124-001-0000 20-08-121-064-0000 20-08-121-062-0000 20-08-110-003-0000 20-08-110-003-0000 20-08-110-003-0000 20-08-110-003-0000 20-08-110-003-0000 20-08-110-003-0000 20-08-110-003-0000 20-08-110-003-0000 20-08-110-003-0000 20-08-110-003-0000 20-08-110-003-0000 20-08-110-0000 20-08-110-0000 20-08-110-0000 | 615 E 63RD ST 5743 S PRAIRIE AVE 5800 S PRINCETON AVE 5631 S HALSTED ST 5839 S HALSTED ST 5839 S HALSTED ST 5839 S FLAWART AVE 6125 S STEWART AVE 6125 S STEWART AVE 5756 S PERRY AVE 5844 S ALUMET AVE 5634 S LOWE AVE 5922 S PRINCETON AVE 341 W 59TH PL 6159 S PRINCETON AVE 3945 S PRINCETON AVE 326 W 60TH PL 6110 S LANGLEY AVE 652 E 63RD ST 330 W 59TH PL 5001 S ASHLAND AVE 5049 S ASHLAND AVE 5151 W 515T ST 4951 S HALSTED ST 4952 S LOOMIS BLVD 4757 S THROOP ST 1222 W 52ND ST 5221 S ABERDEEN ST 5221 S ABERDEEN ST 5222 S ABRAGMON ST 5355 S MAY ST 6038 S INDIANA AVE 831 W 53RD PL 4801 S MORGAN ST | Owned by City | | B3-3 RM-5 RS-3 C1-2 M1-2 RS-3 RS-3 RS-3 RS-3 RS-3 RS-3 RS-3 RS-3 RS-3 RS-3 RS-3 RS-3 RS-3 RS-3 RS-3 RS-3 RS-3 RS-3 RS-3 RS-3 RS-3 RS-3 RS-3 RS-3 RS-3 RS-3 RS-3 RS-3 RS-3 RS-3 RS-3 RS-3 RS-3 RS-3 RS-3 RS-3 RS-3 RS-3 RS-3 RS-3 RS-3 RS-3 RS-3 RS-3 RS-3 RS-3 RS-3 RS-3 RS-3 RS-3 RS-3 RS-3 RS-3 RS-3 RS-3 RS-3 RS-3 RS-3 RS-3 RS-3 RS-3 RS-3 RS-3 RS-3 RS-3 RS-3 RS-3 RS-3 RS-3 RS-3 RS-3 RS-3 RS-3 RS-3 RS-3 RS-3 RS-3 RS-3 RS-3 RS-3 RS-3 RS-3 RS-3 RS-3 RS-3 RS-3 RS-3 RS-3 RS-3 RS-3 RS-3 RS-3 RS-3 RS-3 RS-3 RS-3 RS-3 RS-3 RS-3 RS-3 RS-3 RS-3 RS-3 RS-3 RS-3 RS-3 RS-3 RS-3 RS-3 RS-3 RS-3 RS-3 RS-3 RS-3 RS-3 RS-3 RS-3 RS-3 RS-3 RS-3 RS-3 RS-3 RS-3 RS-3 RS-3 RS-3 RS-3 RS-3 RS-3 RS-3 RS-3 RS-3 RS-3 RS-3 RS-3 RS-3 RS-3 RS-3 RS-3 RS-3 RS-3 RS-3 RS-3 RS-3 RS-3 RS-3 RS-3 RS-3 RS-3 RS-3 RS-3 RS-3 RS-3 RS-3 RS-3 RS-3 RS-3 RS-3 RS-3 RS-3 RS-3 RS-3 RS-3 RS-3 RS-3 RS-3 RS-3 RS-3 RS-3 RS-3 RS-3 RS-3 RS-3 RS-3 RS-3 RS-3 RS-3 RS-3 RS-3 RS-3 RS-3 RS-3 RS-3 RS-3 RS-3 RS-3 RS-3 RS-3 RS-3 RS-3 RS-3 RS-3 RS-3 RS-3 RS-3 RS-3 RS-3 RS-3 RS-3 RS-3 RS-3 RS-3 RS-3 RS-3 RS-3 RS-3 RS-3 RS-3 RS-3 RS-3 RS-3 RS-3 RS-3 RS-3 RS-3 RS-3 RS-3 RS-3 RS-3 RS-3 RS-3 RS-3 RS-3 RS-3 RS-3 RS-3 RS-3 RS-3 RS-3 RS-3 RS-3 RS-3 RS-3 RS-3 RS-3 RS-3 RS-3 RS-3 RS-3 RS-3 RS-3 RS-3 RS-3 RS-3 RS-3 RS-3 RS-3 RS-3 RS-3 RS-3 RS-3 RS-3 RS-3 RS-3 RS-3 RS-3 RS-3 RS-3 RS-3 RS-3 RS-3 RS-3 RS-3 RS-3 RS-3 RS-3 RS-3 RS-3 RS-3 RS-3 RS-3 RS-3 RS-3 RS-3 RS-3 RS-3 RS-3 RS-3 RS-3 RS-3 RS-3 RS-3 RS-3 RS-3 RS-3 RS-3 RS-3 RS-3 RS-3 RS-3 RS-3 RS-3 RS-3 RS-3 RS-3 RS-3 RS-3 RS-3 RS-3 RS-3 RS-3 RS-3 RS-3 RS-3 RS-3 RS-3 RS-3 RS-3 RS-3 RS-3 RS-3 RS-3 RS-3 RS-3 RS-3 RS-3 RS-3 RS-3 RS-3 RS-3 RS-3 RS-3 RS-3 RS-3 RS-3 RS-3 RS-3 RS-3 RS-3 RS-3 RS-3 RS-3 RS-3 RS-3 RS-3 RS-3 | 20 WOODLAWN 20 WASHINGTON PARK 20 ENGLEWOOD 20 ENGLEWOOD 20 ENGLEWOOD 20 ENGLEWOOD 20 ENGLEWOOD 20 ENGLEWOOD 20 WASHINGTON PARK 20 WASHINGTON PARK 20 ENGLEWOOD 20 WOODLAWN 20 WOODLAWN 20 WOODLAWN 20 WOODLAWN 20 NEW CITY | Unverified | | - |
| 20-22-204-004-0000 20-15-117-009-0000 20-16-110-0026-0000 20-16-100-026-0000 20-16-120-008-0000 20-16-120-008-0000 20-16-120-008-0000 20-16-415-012-0000 20-16-415-012-0000 20-16-129-043-0000 20-16-129-043-0000 20-16-129-077-0000 20-16-407-005-0000 20-16-418-007-0000 20-16-418-007-0000 20-16-418-007-0000 20-16-418-007-0000 20-16-418-007-0000 20-16-418-007-0000 20-16-418-007-0000 20-16-418-007-0000 20-16-418-007-0000 20-16-418-001-0000 20-16-418-001-0000 20-16-418-001-0000 20-16-418-001-0000 20-16-418-001-0000 20-111-008-0000 20-08-125-041-0000 20-08-126-041-0000 20-08-112-046-0000 20-08-418-021-0000 20-08-418-021-0000 20-08-418-021-0000 20-08-418-021-0000 20-08-418-021-0000 20-08-418-021-0000 20-08-418-021-0000 20-08-418-021-0000 20-08-418-021-0000 20-08-418-021-0000 20-08-418-031-0000 20-08-418-031-0000 20-08-418-031-0000 20-08-418-031-0000 20-08-418-031-0000 | 615 E 63RD ST 5743 S PRAIRIE AVE 5800 S PRINCETON AVE 5831 S HALSTED ST 5839 S HALSTED ST 5529 S STEWART AVE 6125 S STEWART AVE 5756 S PERRY AVE 5814 S CALUMET AVE 5814 S CALUMET AVE 5922 S PRINCETON AVE 5941 W 59TH PL 6139 S PRINCETON AVE 326 W 60TH PL 6130 S LANGLEY AVE 636 S INDICATOR ST 330 W 59TH PL 5010 S ASHLAND AVE 5915 S PRINCETON AVE 5945 S PRINCETON AVE 5946 S PRINCETON AVE 5946 S PRINCETON AVE 5946 S PRINCETON AVE 5946 S PRINCETON AVE 5951 S PRINCETON AVE 5951 S PRINCETON AVE 5952 S S S S S ANGAMON ST 5955 S ANGAMON ST 5955 S MAY ST 6038 S INDIANA AVE 831 W 53RD PL 8401 S MORGAN ST 5938 S HALSTED ST | Owned by City | | B3-3 RM-5 RS-3 C1-2 M1-2 RS-3 RS-3 RS-3 RS-3 RS-3 RS-3 RS-3 RS-3 RS-3 RS-3 RS-3 RS-3 RS-3 RS-3 RS-3 RS-3 RS-3 RS-3 RS-3 RS-3 RS-3 RS-3 RS-3 RS-3 RS-3 RS-3 RS-3 RS-3 RS-3 RS-3 RS-3 RS-3 RS-3 RS-3 RS-3 RS-3 RS-3 RS-3 RS-3 RS-3 RS-3 RS-3 RS-3 RS-3 RS-3 RS-3 RS-3 RS-3 RS-3 RS-3 RS-3 RS-3 RS-3 RS-3 RS-3 RS-3 RS-3 RS-3 RS-3 RS-3 RS-3 RS-3 RS-3 RS-3 RS-3 RS-3 RS-3 RS-3 RS-3 RS-3 RS-3 RS-3 RS-3 RS-3 RS-3 RS-3 RS-3 RS-3 RS-3 RS-3 RS-3 RS-3 RS-3 RS-3 RS-3 RS-3 RS-3 RS-3 RS-3 RS-3 RS-3 RS-3 RS-3 RS-3 RS-3 RS-3 RS-3 RS-3 RS-3 RS-3 RS-3 RS-3 RS-3 RS-3 RS-3 RS-3 RS-3 RS-3 RS-3 RS-3 RS-3 RS-3 RS-3 RS-3 RS-3 RS-3 RS-3 RS-3 RS-3 RS-3 RS-3 RS-3 RS-3 RS-3 RS-3 RS-3 RS-3 RS-3 RS-3 RS-3 RS-3 RS-3 RS-3 RS-3 RS-3 RS-3 RS-3 RS-3 RS-3 RS-3 RS-3 RS-3 RS-3 RS-3 RS-3 RS-3 RS-3 RS-3 RS-3 RS-3 RS-3 RS-3 RS-3 RS-3 RS-3 RS-3 RS-3 RS-3 RS-3 RS-3 RS-3 RS-3 RS-3 RS-3 RS-3 RS-3 RS-3 RS-3 RS-3 RS-3 RS-3 RS-3 RS-3 RS-3 RS-3 RS-3 RS-3 RS-3 RS-3 RS-3 RS-3 RS-3 RS-3 RS-3 RS-3 RS-3 RS-3 RS-3 RS-3 RS-3 RS-3 RS-3 RS-3 RS-3 RS-3 RS-3 RS-3 RS-3 RS-3 RS-3 RS-3 RS-3 RS-3 RS-3 RS-3 RS-3 RS-3 RS-3 RS-3 RS-3 RS-3 RS-3 RS-3 RS-3 RS-3 RS-3 RS-3 RS-3 RS-3 RS-3 RS-3 RS-3 RS-3 RS-3 RS-3 RS-3 RS-3 RS-3 RS-3 RS-3 RS-3 RS-3 RS-3 RS-3 RS-3 RS-3 RS-3 RS-3 RS-3 RS-3 RS-3 RS-3 RS-3 RS-3 RS-3 RS-3 RS-3 RS-3 RS-3 RS-3 RS-3 RS-3 RS-3 RS-3 RS-3 RS-3 RS-3 RS-3 RS-3 RS-3 RS-3 RS-3 RS-3 RS-3 RS-3 RS-3 RS-3 RS-3 RS-3 RS-3 RS-3 RS-3 RS-3 RS-3 RS-3 RS-3 RS-3 RS-3 RS-3 RS-3 RS-3 RS-3 RS-3 RS-3 RS-3 RS-3 RS-3 RS-3 RS-3 RS-3 RS-3 RS-3 RS-3 RS-3 RS-3 RS-3 RS-3 RS-3 RS-3 RS-3 RS-3 RS-3 RS-3 RS-3 RS-3 RS-3 RS-3 RS-3 RS-3 RS-3 RS-3 RS-3 RS-3 RS-3 RS-3 RS-3 RS-3 RS-3 RS-3 RS-3 RS-3 RS-3 RS-3 RS-3 RS-3 RS-3 RS-3 RS-3 RS-3 RS-3 RS-3 RS-3 RS-3 RS-3 RS-3 RS-3 | 20 WOODLAWN 20 WASHINGTON PARK 20 ENGLEWOOD 20 WASHINGTON PARK 20 WASHINGTON PARK 20 ENGLEWOOD 20 WOODLAWN 20 WOODLAWN 20 WOODLAWN 20 ENGLEWOOD 20 NEW CITY | Unverified | | - |
| 20-22-204-004-0000 20-15-117-009-0000 20-16-110-0026-0000 20-16-100-026-0000 20-16-120-008-0000 20-16-120-008-0000 20-16-120-008-0000 20-16-415-012-0000 20-16-415-012-0000 20-16-129-043-0000 20-16-129-043-0000 20-16-129-077-0000 20-16-407-005-0000 20-16-418-007-0000 20-16-418-007-0000 20-16-418-007-0000 20-16-418-007-0000 20-16-418-007-0000 20-16-418-007-0000 20-16-418-007-0000 20-16-418-007-0000 20-16-418-007-0000 20-16-418-001-0000 20-16-418-001-0000 20-16-418-001-0000 20-16-418-001-0000 20-16-418-001-0000 20-111-008-0000 20-08-125-041-0000 20-08-126-041-0000 20-08-112-046-0000 20-08-418-021-0000 20-08-418-021-0000 20-08-418-021-0000 20-08-418-021-0000 20-08-418-021-0000 20-08-418-021-0000 20-08-418-021-0000 20-08-418-021-0000 20-08-418-021-0000 20-08-418-021-0000 20-08-418-031-0000 20-08-418-031-0000 20-08-418-031-0000 20-08-418-031-0000 20-08-418-031-0000 | 615 E 63RD ST 5743 S PRAIRIE AVE 5800 S PRINCETON AVE 5631 S HALSTED ST 5839 S HALSTED ST 5839 S HALSTED ST 5839 S FLAWART AVE 6125 S STEWART AVE 6125 S STEWART AVE 5756 S PERRY AVE 5844 S ALUMET AVE 5634 S LOWE AVE 5922 S PRINCETON AVE 341 W 59TH PL 6159 S PRINCETON AVE 3945 S PRINCETON AVE 326 W 60TH PL 6110 S LANGLEY AVE 652 E 63RD ST 330 W 59TH PL 5001 S ASHLAND AVE 5049 S ASHLAND AVE 5151 W 515T ST 4951 S HALSTED ST 4952 S LOOMIS BLVD 4757 S THROOP ST 1222 W 52ND ST 5221 S ABERDEEN ST 5221 S ABERDEEN ST 5222 S ABRAGMON ST 5355 S MAY ST 6038 S INDIANA AVE 831 W 53RD PL 4801 S MORGAN ST | Owned by City | | B3-3 RM-5 RS-3 C1-2 M1-2 RS-3 RS-3 RS-3 RS-3 RS-3 RS-3 RS-3 RS-3 RS-3 RS-3 RS-3 RS-3 RS-3 RS-3 RS-3 RS-3 RS-3 RS-3 RS-3 RS-3 RS-3 RS-3 RS-3 RS-3 RS-3 RS-3 RS-3 RS-3 RS-3 RS-3 RS-3 RS-3 RS-3 RS-3 RS-3 RS-3 RS-3 RS-3 RS-3 RS-3 RS-3 RS-3 RS-3 RS-3 RS-3 RS-3 RS-3 RS-3 RS-3 RS-3 RS-3 RS-3 RS-3 RS-3 RS-3 RS-3 RS-3 RS-3 RS-3 RS-3 RS-3 RS-3 RS-3 RS-3 RS-3 RS-3 RS-3 RS-3 RS-3 RS-3 RS-3 RS-3 RS-3 RS-3 RS-3 RS-3 RS-3 RS-3 RS-3 RS-3 RS-3 RS-3 RS-3 RS-3 RS-3 RS-3 RS-3 RS-3 RS-3 RS-3 RS-3 RS-3 RS-3 RS-3 RS-3 RS-3 RS-3 RS-3 RS-3 RS-3 RS-3 RS-3 RS-3 RS-3 RS-3 RS-3 RS-3 RS-3 RS-3 RS-3 RS-3 RS-3 RS-3 RS-3 RS-3 RS-3 RS-3 RS-3 RS-3 RS-3 RS-3 RS-3 RS-3 RS-3 RS-3 RS-3 RS-3 RS-3 RS-3 RS-3 RS-3 RS-3 RS-3 RS-3 RS-3 RS-3 RS-3 RS-3 RS-3 RS-3 RS-3 RS-3 RS-3 RS-3 RS-3 RS-3 RS-3 RS-3 RS-3 RS-3 RS-3 RS-3 RS-3 RS-3 RS-3 RS-3 RS-3 RS-3 RS-3 RS-3 RS-3 RS-3 RS-3 RS-3 RS-3 RS-3 RS-3 RS-3 RS-3 RS-3 RS-3 RS-3 RS-3 RS-3 RS-3 RS-3 RS-3 RS-3 RS-3 RS-3 RS-3 RS-3 RS-3 RS-3 RS-3 RS-3 RS-3 RS-3 RS-3 RS-3 RS-3 RS-3 RS-3 RS-3 RS-3 RS-3 RS-3 RS-3 RS-3 RS-3 RS-3 RS-3 RS-3 RS-3 RS-3 RS-3 RS-3 RS-3 RS-3 RS-3 RS-3 RS-3 RS-3 RS-3 RS-3 RS-3 RS-3 RS-3 RS-3 RS-3 RS-3 RS-3 RS-3 RS-3 RS-3 RS-3 RS-3 RS-3 RS-3 RS-3 RS-3 RS-3 RS-3 RS-3 RS-3 RS-3 RS-3 RS-3 RS-3 RS-3 RS-3 RS-3 RS-3 RS-3 RS-3 RS-3 RS-3 RS-3 RS-3 RS-3 RS-3 RS-3 RS-3 RS-3 RS-3 RS-3 RS-3 RS-3 RS-3 RS-3 RS-3 RS-3 RS-3 RS-3 RS-3 RS-3 RS-3 RS-3 RS-3 RS-3 RS-3 RS-3 RS-3 RS-3 RS-3 RS-3 RS-3 RS-3 RS-3 RS-3 RS-3 RS-3 RS-3 RS-3 RS-3 RS-3 RS-3 RS-3 RS-3 RS-3 RS-3 RS-3 RS-3 RS-3 RS-3 RS-3 RS-3 RS-3 RS-3 RS-3 RS-3 RS-3 RS-3 RS-3 RS-3 RS-3 RS-3 RS-3 RS-3 RS-3 RS-3 RS-3 RS-3 RS-3 RS-3 RS-3 RS-3 RS-3 RS-3 RS-3 RS-3 RS-3 RS-3 RS-3 RS-3 RS-3 RS-3 RS-3 RS-3 RS-3 RS-3 RS-3 RS-3 RS-3 RS-3 RS-3 | 20 WOODLAWN 20 WASHINGTON PARK 20 ENGLEWOOD 20 ENGLEWOOD 20 ENGLEWOOD 20 ENGLEWOOD 20 ENGLEWOOD 20 ENGLEWOOD 20 WASHINGTON PARK 20 WASHINGTON PARK 20 ENGLEWOOD 20 WOODLAWN 20 WOODLAWN 20 WOODLAWN 20 WOODLAWN 20 NEW CITY | Unverified | | - |
| 20-22-204-004-0000 20-15-117-009-0000 20-16-117-009-0000 20-16-100-026-0000 20-16-100-026-0000 20-16-120-008-0000 20-16-120-008-0000 20-16-129-043-0000 20-16-129-043-0000 20-16-129-043-0000 20-16-102-097-0000 20-16-400-035-0000 20-16-403-004-0000 20-16-418-007-0000 20-16-418-007-0000 20-16-418-007-0000 20-15-413-019-0000 20-15-421-031-0000 20-16-400-039-0000 20-16-400-039-0000 20-16-400-039-0000 20-16-400-039-0000 20-16-400-039-0000 20-16-400-039-0000 20-16-400-039-0000 20-16-400-039-0000 20-16-400-039-0000 20-16-400-039-0000 20-16-400-039-0000 20-16-400-039-0000 20-16-400-039-0000 20-16-400-039-0000 20-16-400-039-0000 20-16-400-039-0000 20-16-400-039-0000 20-16-400-039-0000 20-16-400-039-0000 20-16-400-039-0000 20-16-400-039-0000 20-16-400-039-0000 20-16-400-039-0000 20-16-400-039-0000 20-16-400-039-0000 20-16-400-039-0000 20-16-400-039-0000 20-16-400-039-0000 20-16-400-039-0000 20-16-400-039-0000 20-16-400-039-0000 20-16-400-039-0000 20-16-400-039-0000 20-16-400-039-0000 20-16-400-039-0000 20-16-400-039-0000 20-16-400-039-0000 20-16-400-039-0000 20-16-400-039-0000 20-16-400-039-0000 20-16-400-039-0000 20-16-400-039-0000 20-16-400-039-0000 20-16-400-039-0000 20-16-400-039-0000 20-16-400-039-0000 20-16-400-039-0000 20-16-400-039-0000 20-16-400-039-0000 20-16-400-039-0000 20-16-400-039-0000 20-16-400-039-0000 20-16-400-039-0000 20-16-400-039-0000 20-16-400-039-0000 20-16-400-039-0000 20-16-400-039-0000 20-16-400-039-0000 20-16-400-039-0000 20-16-400-039-0000 20-16-400-039-0000 20-16-400-039-0000 20-16-400-039-0000 20-16-400-039-0000 20-16-400-039-0000 20-16-400-039-0000 20-16-400-039-0000 20-16-400-039-0000 20-16-400-039-0000 20-16-40000 20-16-40000 | 615 E 63RD ST 5743 S PRAIRIE AVE 5800 S PRINCETON AVE 5831 S HALSTED ST 5839 S HALSTED ST 5529 S STEWART AVE 6125 S STEWART AVE 5756 S PERRY AVE 5814 S CALUMET AVE 5814 S CALUMET AVE 5922 S PRINCETON AVE 5941 W 59TH PL 6139 S PRINCETON AVE 326 W 60TH PL 6130 S LANGLEY AVE 636 S INDICATOR ST 330 W 59TH PL 5010 S ASHLAND AVE 5915 S PRINCETON AVE 5945 S PRINCETON AVE 5946 S PRINCETON AVE 5946 S PRINCETON AVE 5946 S PRINCETON AVE 5946 S PRINCETON AVE 5951 S PRINCETON AVE 5951 S PRINCETON AVE 5952 S S S S S ANGAMON ST 5955 S ANGAMON ST 5955 S MAY ST 6038 S INDIANA AVE 831 W 53RD PL 8401 S MORGAN ST 5938 S HALSTED ST | Owned by City | | B3-3 RM-5 RS-3 C1-2 M1-2 RS-3 RS-3 RS-3 RS-3 RS-3 RS-3 RS-3 RS-3 RS-3 RS-3 RS-3 RS-3 RS-3 RS-3 RS-3 RS-3 RS-3 RS-3 RS-3 RS-3 RS-3 RS-3 RS-3 RS-3 RS-3 RS-3 RS-3 RS-3 RS-3 RS-3 RS-3 RS-3 RS-3 RS-3 RS-3 RS-3 RS-3 RS-3 RS-3 RS-3 RS-3 RS-3 RS-3 RS-3 RS-3 RS-3 RS-3 RS-3 RS-3 RS-3 RS-3 RS-3 RS-3 RS-3 RS-3 RS-3 RS-3 RS-3 RS-3 RS-3 RS-3 RS-3 RS-3 RS-3 RS-3 RS-3 RS-3 RS-3 RS-3 RS-3 RS-3 RS-3 RS-3 RS-3 RS-3 RS-3 RS-3 RS-3 RS-3 RS-3 RS-3 RS-3 RS-3 RS-3 RS-3 RS-3 RS-3 RS-3 RS-3 RS-3 RS-3 RS-3 RS-3 RS-3 RS-3 RS-3 RS-3 RS-3 RS-3 RS-3 RS-3 RS-3 RS-3 RS-3 RS-3 RS-3 RS-3 RS-3 RS-3 RS-3 RS-3 RS-3 RS-3 RS-3 RS-3 RS-3 RS-3 RS-3 RS-3 RS-3 RS-3 RS-3 RS-3 RS-3 RS-3 RS-3 RS-3 RS-3 RS-3 RS-3 RS-3 RS-3 RS-3 RS-3 RS-3 RS-3 RS-3 RS-3 RS-3 RS-3 RS-3 RS-3 RS-3 RS-3 RS-3 RS-3 RS-3 RS-3 RS-3 RS-3 RS-3 RS-3 RS-3 RS-3 RS-3 RS-3 RS-3 RS-3 RS-3 RS-3 RS-3 RS-3 RS-3 RS-3 RS-3 RS-3 RS-3 RS-3 RS-3 RS-3 RS-3 RS-3 RS-3 RS-3 RS-3 RS-3 RS-3 RS-3 RS-3 RS-3 RS-3 RS-3 RS-3 RS-3 RS-3 RS-3 RS-3 RS-3 RS-3 RS-3 RS-3 RS-3 RS-3 RS-3 RS-3 RS-3 RS-3 RS-3 RS-3 RS-3 RS-3 RS-3 RS-3 RS-3 RS-3 RS-3 RS-3 RS-3 RS-3 RS-3 RS-3 RS-3 RS-3 RS-3 RS-3 RS-3 RS-3 RS-3 RS-3 RS-3 RS-3 RS-3 RS-3 RS-3 RS-3 RS-3 RS-3 RS-3 RS-3 RS-3 RS-3 RS-3 RS-3 RS-3 RS-3 RS-3 RS-3 RS-3 RS-3 RS-3 RS-3 RS-3 RS-3 RS-3 RS-3 RS-3 RS-3 RS-3 RS-3 RS-3 RS-3 RS-3 RS-3 RS-3 RS-3 RS-3 RS-3 RS-3 RS-3 RS-3 RS-3 RS-3 RS-3 RS-3 RS-3 RS-3 RS-3 RS-3 RS-3 RS-3 RS-3 RS-3 RS-3 RS-3 RS-3 RS-3 RS-3 RS-3 RS-3 RS-3 RS-3 RS-3 RS-3 RS-3 RS-3 RS-3 RS-3 RS-3 RS-3 RS-3 RS-3 RS-3 RS-3 RS-3 RS-3 RS-3 RS-3 RS-3 RS-3 RS-3 RS-3 RS-3 RS-3 RS-3 RS-3 RS-3 RS-3 RS-3 RS-3 RS-3 RS-3 RS-3 RS-3 RS-3 RS-3 RS-3 RS-3 RS-3 RS-3 RS-3 RS-3 RS-3 RS-3 RS-3 RS-3 RS-3 RS-3 RS-3 RS-3 RS-3 RS-3 RS-3 RS-3 RS-3 RS-3 RS-3 | 20 WOODLAWN 20 WASHINGTON PARK 20 ENGLEWOOD 20 WASHINGTON PARK 20 WASHINGTON PARK 20 ENGLEWOOD 20 WOODLAWN 20 WOODLAWN 20 WOODLAWN 20 ENGLEWOOD 20 NEW CITY | Unverified | | - |
| 20-22-204-004-0000 20-15-117-009-0000 20-16-117-009-0000 20-16-100-026-0000 20-16-100-026-0000 20-16-120-008-0000 20-16-120-008-0000 20-16-129-003-0000 20-16-129-003-0000 20-16-129-003-0000 20-16-102-007-0000 20-16-102-007-0000 20-16-418-007-0000 20-16-418-007-0000 20-16-419-009-0000 20-16-419-009-0000 20-16-407-019-0000 20-16-407-019-0000 20-18-12-011-0000 20-08-124-001-0000 20-08-124-001-0000 20-08-125-041-0000 20-08-125-041-0000 20-08-125-041-0000 20-08-125-041-0000 20-08-125-041-0000 20-08-125-041-0000 20-08-125-041-0000 20-08-125-041-0000 20-08-125-041-0000 20-08-125-041-0000 20-08-125-041-0000 20-08-125-041-0000 20-08-125-041-0000 20-08-125-041-0000 20-08-125-041-0000 20-08-125-041-0000 20-08-125-041-0000 20-08-125-041-0000 20-08-125-041-0000 20-08-125-041-0000 20-08-125-041-0000 20-08-125-06-003-0000 20-08-125-06-003-0000 20-08-125-06-003-0000 20-08-125-010-0000 20-15-107-017-0000 | 615 E 63RD ST 5743 S PRAIRIE AVE 5800 S PRINCETON AVE 5831 S HALSTED ST 5839 S HALSTED ST 5529 S STEWART AVE 6125 S STEWART AVE 5756 S PERRY AVE 5814 S CALUMET AVE 594 S LOWE AVE 5922 S PRINCETON AVE 594 S PRINCETON AVE 594 S PRINCETON AVE 594 S PRINCETON AVE 595 S PRINCETON AVE 504 S PRINCETON AVE 505 S PRINCETON AVE 506 S PRINCETON AVE 506 S PRINCETON AVE 506 S PRINCETON AVE 507 S PRINCETON AVE 508 S ASHLAND AVE 508 S ASHLAND AVE 509 S ASHLAND AVE 509 S ASHLAND AVE 509 S ASHLAND AVE 5151 W 515T ST 5951 S HALSTED ST 500 S ASHLAND AVE 5154 W 515T ST 5221 S ABERDEEN ST 5222 S SANGAMON ST 5325 S SANGAMON ST 5355 S MAY ST 6038 S INDIANA AVE 331 W 53RD PL 4801 S MAGRAN ST 5338 S HALSTED ST 5340 S MAGRAN ST 5340 S MAGRAN ST 5340 S MAGRAN ST 5340 S MAGRAN ST 53540 S DR MARTIN LUTHER KING JR DR 21 E 56TH ST | Owned by City | | B3-3 RM-5 RS-3 C1-2 M1-2 RS-3 RS-3 RS-3 RM-5 RS-3 RS-3 RS-3 RS-3 RS-3 RS-3 RS-3 RS-3 | 20 WOODLAWN 20 WASHINGTON PARK 20 ENGLEWOOD 20 NEW CITY | Unverified | | - |
| 20-22-204-004-0000 20-15-117-009-0000 20-16-117-009-0000 20-16-100-026-0000 20-16-100-026-0000 20-16-120-008-0000 20-16-120-008-0000 20-16-219-043-0000 20-16-219-043-0000 20-16-219-043-0000 20-16-129-077-0000 20-16-418-007-0000 20-16-418-007-0000 20-16-418-007-0000 20-16-418-007-0000 20-16-418-007-0000 20-16-418-007-0000 20-16-418-007-0000 20-16-418-007-0000 20-16-418-007-0000 20-16-418-007-0000 20-16-400-019-0000 20-16-400-019-0000 20-08-124-001-0000 20-08-124-001-0000 20-08-125-041-0000 20-08-125-041-0000 20-08-106-042-0000 20-08-418-021-0000 20-08-418-021-0000 20-08-418-021-0000 20-08-418-021-0000 20-08-418-021-0000 20-08-418-021-0000 20-08-418-021-0000 20-08-418-021-0000 20-08-418-021-0000 20-08-418-021-0000 20-08-418-021-0000 20-08-418-021-0000 20-08-418-021-0000 20-08-418-021-0000 20-08-418-021-0000 20-08-418-021-0000 20-08-418-021-0000 20-08-418-021-0000 20-08-418-021-0000 20-08-418-021-0000 20-08-418-021-0000 20-08-418-021-0000 20-08-418-021-0000 20-08-418-021-0000 20-08-418-021-0000 20-08-418-021-0000 20-08-418-021-0000 | 615 E 63RD ST 5743 S PRAIRIE AVE 5800 S PRINCETON AVE 5831 S HALSTED ST 5839 S HALSTED ST 5529 S STEWART AVE 6125 S STEWART AVE 5756 S PERRY AVE 5814 S CALUMET AVE 5814 S CALUMET AVE 5822 S PRINCETON AVE 5922 S PRINCETON AVE 5922 S PRINCETON AVE 4019 S PRINCETON AVE 5045 S PRINCETO | Owned by City | | B3-3 RM-5 RS-3 C1-2 M1-2 RS-3 RS-3 RS-3 RS-3 RS-3 RS-3 RS-3 RS-3 | 20 WOODLAWN 20 WASHINGTON PARK 20 ENGLEWOOD 20 NEW CITY 20 NEW CIT | Unverified | | - |
| 20-22-204-004-0000 20-15-117-009-0000 20-16-110-0026-0000 20-16-100-026-0000 20-16-120-008-0000 20-16-120-008-0000 20-16-120-008-0000 20-16-219-043-0000 20-16-219-043-0000 20-16-102-097-0000 20-16-400-035-0000 20-16-402-005-0000 20-16-418-007-0000 20-16-418-007-0000 20-16-418-007-0000 20-15-413-019-0000 20-15-421-031-0000 20-15-421-031-0000 20-15-421-031-0000 20-08-124-001-0000 20-08-124-001-0000 20-08-124-001-0000 20-08-124-001-0000 20-08-121-006-0000 20-08-121-006-0000 20-08-121-006-0000 20-08-121-006-0000 20-08-410-009-0000 20-08-410-009-0000 20-08-410-009-0000 20-08-410-009-0000 20-08-410-009-0000 20-08-410-009-0000 20-08-410-0000 20-08-410-0000 20-08-410-0000 20-08-410-0000 20-08-410-0000 20-08-410-0000 20-08-410-0000 20-08-410-0000 20-08-410-0000 20-08-410-0000 20-08-410-0000 20-08-410-0000 20-08-410-0000 20-08-410-0000 20-08-410-0000 20-08-410-0000 20-08-410-0000 20-08-410-0000 20-08-410-0000 | 615 E 63RD ST 5743 S PRAIRIE AVE 5800 S PRINCETON AVE 5631 S HALSTED ST 5839 S HALSTED ST 5839 S HALSTED ST 5529 S STEWART AVE 6125 S STEWART AVE 6125 S STEWART AVE 6125 S STEWART AVE 5756 S PERRY AVE 5814 S CALUMET AVE 5834 S LOWE AVE 5922 S PRINCETON AVE 3941 W 59TH PL 6159 S PRINCETON AVE 341 W 59TH PL 6159 S PRINCETON AVE 346 W 60TH PL 6110 S LANGLEY AVE 652 E 63RD ST 330 W 59TH PL 5001 S ASHLAND AVE 5049 S ASHLAND AVE 5144 W 515T ST 4951 S HALSTED ST 4951 S HALSTED ST 5221 S ABERDEEN ST 5222 S SANGAMON ST 5355 S MAY ST 6338 S INDIANA AVE 831 W 53RD PL 4801 S MORGAN ST 5338 S HALSTED ST 5540 S DR MARTIN LUTHER KING JR DR 21 E 56TH ST 5101 S MAY ST 5101 S MARY ST 5101 S MARY ST 5101 S MARY ST 5101 S MARY ST | Owned by City | | B3-3 RM-5 RS-3 C1-2 M1-2 RS-3 RS-3 RS-3 RS-3 RS-3 RS-3 RS-3 RS-3 | 20 WOODLAWN 20 WASHINGTON PARK 20 ENGLEWOOD 20 ENGLEWOOD 20 ENGLEWOOD 20 ENGLEWOOD 20 ENGLEWOOD 20 ENGLEWOOD 20 WASHINGTON PARK 20 ENGLEWOOD 20 NEW CITY | Unverified | | - |
| 20-22-204-004-0000 20-15-117-009-0000 20-16-110-0026-0000 20-16-100-026-0000 20-16-120-008-0000 20-16-120-008-0000 20-16-120-008-0000 20-16-129-043-0000 20-16-129-043-0000 20-15-123-013-0000 20-16-102-0977-0000 20-16-402-005-0000 20-16-418-007-0000 20-16-418-007-0000 20-16-418-007-0000 20-16-418-007-0000 20-16-418-007-0000 20-16-418-007-0000 20-16-418-007-0000 20-16-418-007-0000 20-16-418-007-0000 20-16-418-007-0000 20-16-418-007-0000 20-16-418-007-0000 20-16-418-009-0000 20-16-418-009-0000 20-18-12-018-0000 20-08-112-0000 20-08-112-0000 20-08-112-0000 20-08-112-0000 20-08-112-0000 20-08-112-0000 20-08-112-0000 20-08-112-0000 20-08-112-0000 20-08-112-0000 20-08-112-0000 20-08-112-0000 20-08-112-0000 20-08-112-0000 20-08-112-0000 20-08-112-0000 20-08-112-0000 20-08-112-0000 20-08-112-0000 20-08-112-0000 20-08-112-0000 20-08-112-0000 20-08-112-0000 20-08-112-0000 20-08-112-0000 20-08-112-0000 20-08-112-0000 20-08-112-0000 20-08-112-0010000 20-08-112-001-0000 20-08-112-001-0000 20-08-112-001-0000 20-08-112-001-0000 20-08-112-001-0000 20-08-112-001-0000 20-08-112-001-0000 20-08-112-001-0000 20-08-112-001-0000 20-08-112-001-0000 20-08-112-001-0000 20-08-112-001-0000 20-08-112-001-0000 20-08-112-001-0000 | 615 E 63RD ST 5743 S PRAIRIE AVE 5800 S PRINCETON AVE 5831 S HALSTED ST 5839 S HALSTED ST 5529 S STEWART AVE 6125 S STEWART AVE 5756 S PERRY AVE 5814 S CALUMET AVE 5814 S CALUMET AVE 5922 S PRINCETON AVE 5922 S PRINCETON AVE 5941 W 59TH PL 6159 S PRINCETON AVE 5945 S PRINCETON AVE 5945 S PRINCETON AVE 5040 S ASHLAND AVE 5040 S ASHLAND AVE 5049 S ASHLAND AVE 5151 W 515T ST 4951 S HALSTED ST 4951 S HALSTED ST 5201 S SANGAMON ST 5201 S ASHCAND ST 5202 S SANGAMON ST 5303 S INDIANA AVE 831 W 53RD PL 831 S HALSTED ST 6038 S INDIANA AVE 831 W 53RD PL 831 S MORGAN ST 5338 S HALSTED ST 5338 S HALSTED ST 5338 S HALSTED ST 5340 S DR MARTIN LUTHER KING JR DR 21 E 56TH ST 5101 S MAY ST 5110 W 51ST ST | Owned by City | | B3-3 RM-5 RS-3 C1-2 M1-2 RS-3 RS-3 RS-3 RS-3 RS-3 RS-3 RS-3 RS-3 | 20 WOODLAWN 20 WASHINGTON PARK 20 ENGLEWOOD 20 NEW CITY | Unverified | | - |
| 20-22-204-004-0000 20-15-117-009-0000 20-16-117-009-0000 20-16-100-026-0000 20-16-100-026-0000 20-16-120-008-0000 20-16-120-008-0000 20-16-219-043-0000 20-16-219-043-0000 20-16-219-043-0000 20-16-418-007-0000 20-16-418-007-0000 20-16-418-007-0000 20-16-418-007-0000 20-16-418-007-0000 20-16-418-007-0000 20-16-418-007-0000 20-16-418-007-0000 20-16-418-007-0000 20-16-418-007-0000 20-16-418-007-0000 20-16-418-007-0000 20-16-418-007-0000 20-16-400-019-0000 20-16-400-019-0000 20-08-124-001-0000 20-08-124-001-0000 20-08-125-041-0000 20-08-106-042-0000 20-08-412-022-0000 20-08-412-022-0000 20-08-412-022-0000 20-08-412-010-0000 20-08-412-010-0000 20-08-412-010-0000 20-08-412-010-0000 20-08-412-010-0000 20-08-412-011-0000 20-08-412-011-0000 20-08-412-011-0000 20-08-412-011-0000 20-08-412-011-0000 20-08-412-011-0000 20-08-412-011-0000 20-08-412-011-0000 20-08-412-011-0000 20-08-412-011-0000 20-08-412-011-0000 20-08-412-012-0000 20-08-412-012-0000 20-08-412-012-0000 20-08-412-012-0000 20-08-412-012-0000 20-08-412-012-0000 20-08-412-012-0000 20-08-412-012-0000 20-08-412-012-0000 20-08-412-012-0000 20-08-412-012-0000 20-08-412-012-0000 20-08-412-012-0000 20-08-412-012-0000 20-08-412-012-0000 20-08-412-012-0000 20-08-412-012-0000 20-08-412-012-0000 20-08-412-012-0000 20-08-412-012-0000 20-08-412-012-0000 20-08-412-012-0000 20-08-412-012-0000 20-08-412-012-0000 20-08-412-012-0000 20-08-412-012-0000 20-08-412-012-0000 20-08-412-012-0000 20-08-412-012-0000 20-08-412-012-0000 20-08-412-012-0000 20-08-412-012-0000 20-08-412-012-0000 20-08-412-012-0000 20-08-412-012-0000 20-08-412-012-0000 20-08-412-012-0000 20-08-412-012-0000 20-08-412-012-0000 20-08-412-012-0000 20-08-412-012-0000 | 615 E 63RD ST 5743 S PRAIRIE AVE 5800 S PRINCETON AVE 5831 S HALSTED ST 5839 S HALSTED ST 5529 S STEWART AVE 6125 S STEWART AVE 5756 S PERRY AVE 5814 S CALUMET AVE 5814 S CALUMET AVE 5822 S PRINCETON AVE 5834 S COMPANY 5834 S PRINCETON AVE 5834 S PRINCETON AVE 5834 NOT STAN STAN STAN STAN STAN STAN STAN STA | Owned by City | | B3-3 RM-5 RS-3 C1-2 M1-2 RS-3 RS-3 RS-3 RS-3 RS-3 RS-3 RS-3 RS-3 | 20 WOODLAWN 20 WASHINGTON PARK 20 ENGLEWOOD 20 NEW CITY 20 WASHINGTON PARK 20 WASHINGTON PARK 20 WASHINGTON PARK 20 WASHINGTON PARK 20 NEW CITY | Unverified | | - |
| 20-22-204-004-0000 20-15-117-009-0000 20-16-117-009-0000 20-16-100-026-0000 20-16-100-026-0000 20-16-120-008-0000 20-16-120-008-0000 20-16-219-043-0000 20-16-219-043-0000 20-16-219-043-0000 20-16-418-007-0000 20-16-418-007-0000 20-16-418-007-0000 20-16-418-007-0000 20-16-418-007-0000 20-16-418-007-0000 20-16-418-007-0000 20-16-418-007-0000 20-16-418-007-0000 20-16-418-007-0000 20-16-418-007-0000 20-16-418-007-0000 20-16-418-007-0000 20-16-400-019-0000 20-16-400-019-0000 20-08-124-001-0000 20-08-124-001-0000 20-08-125-041-0000 20-08-106-042-0000 20-08-412-022-0000 20-08-412-022-0000 20-08-412-022-0000 20-08-412-010-0000 20-08-412-010-0000 20-08-412-010-0000 20-08-412-010-0000 20-08-412-010-0000 20-08-412-011-0000 20-08-412-011-0000 20-08-412-011-0000 20-08-412-011-0000 20-08-412-011-0000 20-08-412-011-0000 20-08-412-011-0000 20-08-412-011-0000 20-08-412-011-0000 20-08-412-011-0000 20-08-412-011-0000 20-08-412-012-0000 20-08-412-012-0000 20-08-412-012-0000 20-08-412-012-0000 20-08-412-012-0000 20-08-412-012-0000 20-08-412-012-0000 20-08-412-012-0000 20-08-412-012-0000 20-08-412-012-0000 20-08-412-012-0000 20-08-412-012-0000 20-08-412-012-0000 20-08-412-012-0000 20-08-412-012-0000 20-08-412-012-0000 20-08-412-012-0000 20-08-412-012-0000 20-08-412-012-0000 20-08-412-012-0000 20-08-412-012-0000 20-08-412-012-0000 20-08-412-012-0000 20-08-412-012-0000 20-08-412-012-0000 20-08-412-012-0000 20-08-412-012-0000 20-08-412-012-0000 20-08-412-012-0000 20-08-412-012-0000 20-08-412-012-0000 20-08-412-012-0000 20-08-412-012-0000 20-08-412-012-0000 20-08-412-012-0000 20-08-412-012-0000 20-08-412-012-0000 20-08-412-012-0000 20-08-412-012-0000 20-08-412-012-0000 20-08-412-012-0000 | 615 E 63RD ST 5743 S PRAIRIE AVE 5800 S PRINCETON AVE 5831 S HALSTED ST 5839 S HALSTED ST 5529 S STEWART AVE 6125 S STEWART AVE 5756 S PERRY AVE 5814 S CALUMET AVE 5814 S CALUMET AVE 5922 S PRINCETON AVE 5922 S PRINCETON AVE 5941 W 59TH PL 6159 S PRINCETON AVE 5945 S PRINCETON AVE 5945 S PRINCETON AVE 5040 S ASHLAND AVE 5040 S ASHLAND AVE 5049 S ASHLAND AVE 5151 W 515T ST 4951 S HALSTED ST 4951 S HALSTED ST 5201 S SANGAMON ST 5201 S ASHCAND ST 5202 S SANGAMON ST 5303 S INDIANA AVE 831 W 53RD PL 831 S HALSTED ST 6038 S INDIANA AVE 831 W 53RD PL 831 S MORGAN ST 5338 S HALSTED ST 5338 S HALSTED ST 5338 S HALSTED ST 5340 S DR MARTIN LUTHER KING JR DR 21 E 56TH ST 5101 S MAY ST 5110 W 51ST ST | Owned by City | | B3-3 RM-5 RS-3 C1-2 M1-2 RS-3 RS-3 RS-3 RS-3 RS-3 RS-3 RS-3 RS-3 | 20 WOODLAWN 20 WASHINGTON PARK 20 ENGLEWOOD 20 NEW CITY | Unverified | | - |
| 20-22-204-004-0000 20-15-117-009-0000 20-16-110-0026-0000 20-16-100-026-0000 20-16-120-008-0000 20-16-120-008-0000 20-16-120-008-0000 20-16-129-013-0000 20-16-129-013-0000 20-16-102-097-0000 20-16-102-097-0000 20-16-400-035-0000 20-16-418-007-0000 20-16-418-007-0000 20-16-418-007-0000 20-16-418-007-0000 20-15-413-019-0000 20-15-413-019-0000 20-15-421-031-0000 20-16-400-039-0000 20-18-141-001-0000 20-08-124-001-0000 20-08-124-001-0000 20-08-124-001-0000 20-08-121-004-0000 20-08-121-004-0000 20-08-412-002-0000 20-08-410-009-0000 20-08-410-009-0000 20-08-410-009-0000 20-08-410-009-0000 20-08-410-009-0000 20-08-410-009-0000 20-08-410-009-0000 20-08-410-009-0000 20-08-410-009-0000 20-08-410-009-0000 20-08-410-009-0000 20-08-410-009-0000 20-08-410-001-0000 20-08-410-001-0000 20-08-410-001-0000 20-08-410-001-0000 20-08-412-044-0000 20-08-412-044-0000 20-08-412-044-0000 20-08-412-044-0000 20-08-412-044-0000 20-08-412-044-0000 20-08-412-004-0000 20-08-412-044-0000 20-08-412-044-0000 20-08-412-004-0000 | 615 E 63RD ST 5743 S PRAIRIE AVE 5800 S PRINCETON AVE 5831 S HALSTED ST 5839 S HALSTED ST 5529 S STEWART AVE 6125 S STEWART AVE 5756 S PERRY AVE 5814 S CALUMET AVE 5814 S CALUMET AVE 5822 S PRINCETON AVE 5834 S PRINCETON AVE 5834 S PRINCETON AVE 5834 NOWER STEPPER STEPP | Owned by City | | B3-3 RM-5 RS-3 C1-2 M1-2 RS-3 RS-3 RS-3 RS-3 RS-3 RS-3 RS-3 RS-3 | 20 WOODLAWN 20 WASHINGTON PARK 20 ENGLEWOOD 20 NEW CITY 20 WASHINGTON PARK 20 WASHINGTON PARK 20 WASHINGTON PARK 20 WASHINGTON PARK 20 NEW CITY | Unverified | | - |
| 20-22-204-004-0000 20-15-117-009-0000 20-16-110-0026-0000 20-16-100-026-0000 20-16-120-008-0000 20-16-120-008-0000 20-16-120-008-0000 20-16-129-043-0000 20-16-129-043-0000 20-15-123-013-0000 20-16-129-077-0000 20-16-102-077-0000 20-16-418-007-0000 20-16-418-007-0000 20-16-418-007-0000 20-16-418-007-0000 20-16-418-007-0000 20-16-418-007-0000 20-16-418-007-0000 20-16-418-007-0000 20-16-418-007-0000 20-16-418-007-0000 20-16-418-007-0000 20-16-418-007-0000 20-16-418-019-0000 20-16-400-019-0000 20-16-400-019-0000 20-08-112-001-0000 20-08-112-001-0000 20-08-112-001-0000 20-08-110-010-0000 20-08-110-010-0000 20-08-110-010-0000 20-08-110-010-0000 20-08-110-010-0000 20-08-110-010-0000 20-08-110-010-0000 20-08-110-010-0000 20-08-110-010-0000 20-08-110-010-0000 20-08-110-010-0000 20-08-110-010-0000 20-08-110-010-0000 20-08-110-010-0000 20-08-110-010-0000 20-08-110-010-0000 20-08-110-010-0000 20-08-110-010-0000 20-08-110-010-0000 20-08-110-010-0000 20-08-110-010-0000 20-08-110-010-0000 20-08-110-010-0000 20-08-110-010-0000 20-08-110-010-0000 20-08-110-010-0000 20-08-110-010-0000 20-08-110-010-0000 20-08-110-010-0000 20-08-110-010-0000 20-08-110-010-0000 20-08-110-010-0000 20-08-110-010-0000 20-08-110-010-0000 20-08-110-010-0000 20-08-110-010-0000 20-08-110-010-0000 20-08-110-010-0000 20-08-110-010-0000 20-08-110-010-0000 20-08-110-010-0000 20-08-110-010-0000 20-08-110-010-0000 20-08-110-010-0000 20-08-110-010-0000 20-08-110-010-0000 20-08-110-010-0000 20-08-110-010-0000 20-08-110-010-0000 20-08-110-010-0000 20-08-110-010-0000 20-08-110-010-0000 20-08-110-010-0000 20-08-110-010-0000 20-08-110-010-0000 20-08-110-010-0000 20-08-110-010-0000 20-08-110-010-0000 20-08-110-010-0000 20-08-110-010-0000 20-08-110-010-0000 20-08-110-010-0000 20-08-110-010-0000 20-08-110-010-0000 20-08-110-010-0000 20-08-110-010-0000 20-08-110-010-0000 20-08-110-010-0000 20-08-110-010-0000 20-08-110-010-0000 20-08-110-010-0000 | 615 E 63RD ST 5743 S PRAIRIE AVE 5800 S PRINCETON AVE 5631 S HALSTED ST 5839 S HALSTED ST 5839 S TEWART AVE 6125 S STEWART AVE 6125 S STEWART AVE 6125 S STEWART AVE 6125 S STEWART AVE 5814 S CALUMET AVE 5834 S LOWE AVE 5922 S PRINCETON AVE 5934 S LOWE AVE 5922 S PRINCETON AVE 341 W 59TH PL 6159 S PRINCETON AVE 5945 S PRINCETON AVE 5945 S PRINCETON AVE 5945 S PRINCETON AVE 5045 S ASHLAND AVE 5049 S ASHLAND AVE 5049 S ASHLAND AVE 5049 S ASHLAND AVE 5049 S ASHLAND AVE 5114 W 515T ST 4951 S HALSTED ST 4951 S HALSTED ST 5221 S ABERDEEN ST 5222 S ANGAMON ST 5355 S MAY ST 5038 S INDIANA AVE 831 W 53RD PL 4801 S MORGAN ST 5338 S HALSTED ST 5540 S OR MARTIN LUTHER KING JR DR 21 E 56TH ST 5101 S MAY ST | Owned by City | | B3-3 RM-5 RS-3 C1-2 M1-2 RS-3 RS-3 RS-3 RS-3 RS-3 RS-3 RS-3 RS-3 | 20 WOODLAWN 20 WASHINGTON PARK 20 ENGLEWOOD 20 ENGLEWOOD 20 ENGLEWOOD 20 ENGLEWOOD 20 ENGLEWOOD 20 WASHINGTON PARK 20 ENGLEWOOD 20 NEW CITY | Unverified | | - |
| 20-22-204-004-0000 20-15-117-009-0000 20-16-117-009-0000 20-16-100-026-0000 20-16-100-026-0000 20-16-120-008-0000 20-16-120-008-0000 20-16-219-043-0000 20-16-219-043-0000 20-16-219-043-0000 20-16-418-017-0000 20-16-418-007-0000 20-16-418-007-0000 20-16-418-007-0000 20-16-418-007-0000 20-16-418-007-0000 20-16-418-007-0000 20-16-418-019-0000 20-16-418-019-0000 20-16-418-019-0000 20-16-418-019-0000 20-16-418-019-0000 20-16-418-019-0000 20-16-418-019-0000 20-16-418-019-0000 20-16-418-019-0000 20-16-418-019-0000 20-16-418-019-0000 20-18-12-019-0000 20-08-12-019-0000 20-08-12-019-0000 20-08-12-019-0000 20-08-12-019-0000 20-08-12-019-0000 20-08-12-019-0000 20-08-12-019-0000 20-08-12-019-0000 20-08-12-019-0000 20-08-12-019-0000 20-08-12-019-0000 20-08-12-019-0000 20-08-12-019-0000 20-08-12-019-0000 20-08-12-019-0000 20-08-12-019-0000 20-08-12-019-0000 20-08-12-019-0000 20-08-12-019-0000 20-08-12-019-0000 20-08-12-019-0000 20-08-12-019-0000 20-08-12-019-0000 20-08-12-019-0000 20-08-12-019-0000 20-08-12-019-0000 20-08-12-019-0000 20-08-12-019-0000 20-08-12-019-0000 20-08-12-019-0000 20-08-12-019-0000 20-08-12-019-0000 20-08-12-019-0000 20-08-12-019-0000 20-08-12-019-0000 20-08-12-019-0000 20-08-12-019-0000 | 615 E 63RD ST 5743 S PRAIRIE AVE 5800 S PRINCETON AVE 5831 S HALSTED ST 5839 S HALSTED ST 5529 S STEWART AVE 6125 S STEWART AVE 5756 S PERRY AVE 5814 S CALUMET AVE 5814 S CALUMET AVE 5822 S PRINCETON AVE 5834 S COMPANY 5834 S PRINCETON AVE 5834 S PRINCETON AVE 5834 S PRINCETON AVE 5836 S PRINCETON AVE 5836 S PRINCETON AVE 5836 S PRINCETON AVE 5845 S PRINCETON AVE 5846 S PRINCETON AVE 5847 S PRINCETON AVE 5847 S PRINCETON AVE 5848 S PRINCETON AVE 5849 S PRINCETON AVE | Owned by City | | B3-3 RM-5 RS-3 C1-2 M1-2 RS-3 RS-3 RS-3 RS-3 RS-3 RS-3 RS-3 RS-3 | 20 WOODLAWN 20 WASHINGTON PARK 20 ENGLEWOOD 20 WOODLAWN 20 WOODLAWN 20 WOODLAWN 20 ENGLEWOOD 20 NEW CITY | Unverified | | - |
| 20-22-204-004-0000 20-15-117-009-0000 20-16-110-0026-0000 20-16-120-008-0000 20-16-120-008-0000 20-16-120-008-0000 20-16-120-008-0000 20-16-129-003-0000 20-16-219-003-0000 20-16-102-097-0000 20-16-400-035-0000 20-16-402-005-0000 20-16-418-007-0000 20-16-418-007-0000 20-16-418-007-0000 20-15-413-019-0000 20-15-413-019-0000 20-15-421-031-0000 20-15-421-031-0000 20-08-124-001-0000 20-08-124-001-0000 20-08-124-001-0000 20-08-121-001-0000 20-08-121-001-0000 20-08-121-001-0000 20-08-121-001-0000 20-08-121-001-0000 20-08-121-001-0000 20-08-121-001-0000 20-08-121-001-0000 20-08-121-001-0000 20-08-121-001-0000 20-08-121-001-0000 20-08-121-001-0000 20-08-121-001-0000 20-08-121-001-0000 20-08-121-001-0000 20-08-121-001-0000 20-08-121-001-0000 20-08-121-001-0000 20-08-121-001-0000 20-08-121-001-0000 20-08-121-001-0000 20-08-121-001-0000 20-08-121-001-0000 20-08-121-001-0000 20-08-121-001-0000 20-08-121-001-0000 20-08-121-001-0000 20-08-121-001-0000 20-08-121-001-0000 20-08-121-001-0000 20-08-121-001-0000 20-08-121-001-0000 20-08-121-0000 20-08-121-0000 20-08-121-0000 20-08-121-0000 | 615 E 63RD ST 5743 S PRAIRIE AVE 5800 S PRINCETON AVE 5631 S HALSTED ST 5839 S HALSTED ST 5839 S HALSTED ST 5839 S FREWART AVE 6125 S STEWART AVE 6125 S STEWART AVE 6125 S STEWART AVE 5134 S CALUMET AVE 5634 S LOWE AVE 9922 S PRINCETON AVE 341 W 59TH PL 6139 S PRINCETON AVE 341 W 59TH PL 6139 S PRINCETON AVE 346 W 60TH PL 6110 S LANGLEY AVE 652 E 63RD ST 330 W 59TH PL 5001 S ASHLAND AVE 5049 S ASHLAND AVE 5049 S ASHLAND AVE 1514 W 515T ST 4951 S HALSTED ST 4951 S HALSTED ST 5221 S ABREDEEN ST 5202 S SANGAMON ST 5355 S MAY ST 5038 S INDIANA AVE 831 W 53RD PL 4801 S MORGAN ST 5358 S HALSTED ST 5540 S DR MARTIN LUTHER KING JR DR 21 E 56TH ST 5101 S MAY ST 5110 W 515T ST 5152 S CARPENTER ST 5156 S CARPENTER ST 5156 S CARPENTER ST 5156 S CARPENTER ST 5363 S MA MARTIN LUTHER KING JR DR 5919 S WABASSH AVE | Owned by City | | B3-3 RM-5 RS-3 C1-2 M1-2 RS-3 RS-3 RS-3 RS-3 RS-3 RS-3 RS-3 RS-3 | 20 WOODLAWN 20 WASHINGTON PARK 20 ENGLEWOOD 20 ENGLEWOOD 20 ENGLEWOOD 20 ENGLEWOOD 20 ENGLEWOOD 20 ENGLEWOOD 20 WASHINGTON PARK 20 ENGLEWOOD 20 NEW CITY 20 N | Unverified | | - |
| 20-22-204-004-0000 20-15-117-009-0000 20-16-110-0026-0000 20-16-100-026-0000 20-16-120-008-0000 20-16-120-008-0000 20-16-120-008-0000 20-16-129-043-0000 20-16-129-043-0000 20-16-129-043-0000 20-16-129-043-0000 20-16-129-077-0000 20-16-418-007-0000 20-16-418-007-0000 20-16-418-007-0000 20-16-418-007-0000 20-16-418-007-0000 20-16-418-007-0000 20-16-418-007-0000 20-16-418-007-0000 20-16-418-007-0000 20-16-418-007-0000 20-16-418-007-0000 20-16-418-007-0000 20-16-418-019-0000 20-16-418-019-0000 20-16-418-019-0000 20-16-418-019-0000 20-08-128-018-018-018-018-018-018-018-018-018-01 | 615 E 63RD ST 5743 S PRAIRIE AVE 5800 S PRINCETON AVE 5831 S HALSTED ST 5839 S HALSTED ST 5529 S STEWART AVE 6125 S STEWART AVE 6125 S STEWART AVE 5756 S PERRY AVE 5814 S CALUMET AVE 5814 S CALUMET AVE 5824 S LOWE AVE 5922 S PRINCETON AVE 5941 W 59TH PL 6139 S PRINCETON AVE 5945 S PRINCETON AVE 5945 S PRINCETON AVE 5945 S PRINCETON AVE 5945 S PRINCETON AVE 5045 S PRINCETON AVE 5047 S | Owned by City Ow | | B3-3 RM-5 RS-3 C1-2 M1-2 RS-3 RS-3 RS-3 RS-3 RS-3 RS-3 RS-3 RS-3 | 20 WOODLAWN 20 WASHINGTON PARK 20 ENGLEWOOD 20 WOODLAWN 20 WOODLAWN 20 WOODLAWN 20 WOODLAWN 20 WOODLAWN 20 ENGLEWOOD 20 NEW CITY | Unverified | | - |
| 20-22-204-004-0000 20-15-117-009-0000 20-16-117-009-0000 20-16-100-026-0000 20-16-100-026-0000 20-16-120-008-0000 20-16-120-008-0000 20-16-415-012-0000 20-16-415-012-0000 20-16-415-012-0000 20-16-413-0000 20-16-4102-035-0000 20-16-418-007-0000 20-16-418-007-0000 20-16-418-007-0000 20-16-418-007-0000 20-16-418-007-0000 20-16-418-019-0000 20-16-418-019-0000 20-16-418-019-0000 20-16-400-019-0000 20-16-400-019-0000 20-16-400-019-0000 20-08-125-041-0000 20-08-125-041-0000 20-08-125-041-0000 20-08-125-041-0000 20-08-125-041-0000 20-08-106-042-0000 20-08-106-042-0000 20-08-106-042-0000 20-08-106-042-0000 20-08-106-042-0000 20-08-106-042-0000 20-08-106-042-0000 20-08-106-042-0000 20-08-106-042-0000 20-08-106-042-0000 20-08-106-042-0000 20-08-106-042-0000 20-08-106-042-0000 20-08-106-042-0000 20-08-106-042-0000 20-08-11-010-0000 20-08-11-010-0000 20-08-11-010-0000 20-08-11-010-0000 20-08-11-010-0000 20-08-11-010-0000 20-08-11-010-0000 20-08-11-010-0000 20-08-11-010-0000 20-08-11-010-0000 20-08-11-010-0000 20-08-11-010-0000 20-08-11-010-0000 20-08-11-010-0000 20-08-11-010-0000 20-08-11-010-0000 20-08-11-010-0000 20-08-11-010-0000 20-08-11-010-0000 20-08-11-0000 20-08-11-0000 20-08-11-0000 20-08-11-0000 20-08-11-0000 20-08-11-0000 20-08-11-0000 20-08-11-0000 20-08-11-0000 20-08-11-0000 20-08-11-0000 20-08-11-0000 20-08-11-0000 20-08-11-0000 20-08-11-0000 20-08-11-0000 20-08-11-0000 20-08-11-0000 20-08-11-0000 20-08-11-0000 20-08-11-0000 20-08-11-0000 20-08-11-0000 20-08-11-0000 20-08-11-0000 20-08-11-0000 20-08-11-0000000 20-08-11-00000 20-08-11-00000000000 20-08-11-0000000000000000000000000000000 | 615 E 63RD ST 5743 S PRAIRIE AVE 5800 S PRINCETON AVE 5831 S HALSTED ST 5839 S HALSTED ST 5529 S STEWART AVE 6125 S STEWART AVE 5756 S PERRY AVE 5814 S CALUMET AVE 5814 S CALUMET AVE 5834 S LOWE AVE 5922 S PRINCETON AVE 5941 S PRINCETON AVE 5945 S PRINCETON AVE 5946 W 6071 PL 5011 S ASHLAND AVE 5049 S ASHLAND AVE 5049 S ASHLAND AVE 5049 S ASHLAND AVE 5114 W 51ST ST 5952 S LOOMIS BLVD 4757 S THROOP ST 1222 W 52ND ST 5222 S ARGAMON ST 5355 S RMAY ST 5038 S INDIAMA AVE 831 W 53RD PL 4801 S MORGAN ST 5355 MAY ST 5100 S MAY ST 5110 W 51ST ST 5152 S CARPENTER ST 5005 S ADA ST 5353 S HALSTED ST 5824 S DR MARTIN LUTHER KING JR DR 5919 S WARASH AVE 920 W 51ST PL | Owned by City | | B3-3 RM-5 RS-3 C1-2 M1-2 RS-3 RS-3 RS-3 RS-3 RS-3 RS-3 RS-3 RS-3 | 20 WOODLAWN 20 WASHINGTON PARK 20 ENGLEWOOD 20 WASHINGTON PARK 20 ENGLEWOOD 20 WOODLAWN 20 WOODLAWN 20 WOODLAWN 20 ENGLEWOOD 20 NEW CITY 20 NEW C | Unverified | | - |
| 20-22-204-004-0000 20-15-117-009-0000 20-16-110-0026-0000 20-16-100-0026-0000 20-16-120-008-0000 20-16-120-008-0000 20-16-120-0010000 20-16-415-012-0000 20-16-415-012-0000 20-16-415-012-0000 20-16-412-007-0000 20-16-412-007-0000 20-16-412-007-0000 20-16-412-007-0000 20-16-413-007-0000 20-16-413-007-0000 20-16-413-019-0000 20-16-413-019-0000 20-16-407-019-0000 20-16-407-019-0000 20-16-407-019-0000 20-16-407-019-0000 20-16-407-019-0000 20-16-407-019-0000 20-16-407-019-0000 20-16-407-019-0000 20-16-407-019-0000 20-16-407-019-0000 20-16-407-019-0000 20-16-407-019-0000 20-12-019-011-0000 20-08-110-019-0000 20-08-110-019-0000 20-08-110-019-0000 20-08-110-019-0000 20-08-110-019-0000 20-08-110-019-0000 20-08-110-019-0000 20-08-110-010-0000 20-08-110-010-0000 20-08-110-010-0000 20-08-110-010-0000 20-08-110-010-0000 20-08-110-010-0000 20-08-110-010-0000 20-08-110-010-0000 20-08-110-010-0000 20-08-110-010-0000 20-08-110-010-0000 20-08-110-010-0000 20-08-110-010-0000 20-08-110-010-0000 20-15-110-010-0000 20-15-110-010-0000 20-15-110-010-0000 20-15-110-010-0000 20-15-110-010-0000 20-15-110-010-0000 20-15-110-010-0000 20-15-110-010-0000 20-15-110-010-0000 20-15-110-010-0000 20-15-110-010-0000 20-15-110-010-0000 20-15-110-010-0000 20-15-110-010-0000 20-15-110-010-0000 20-15-110-010-0000 20-15-110-010-0000 20-15-110-010-0000 20-15-110-010-0000 20-15-110-010-0000 20-15-110-010-0000 20-15-110-010-0000 20-15-110-010-0000 20-15-110-010-0000 20-15-110-010-0000 20-15-110-010-0000 20-15-110-010-0000 20-15-110-010-0000 20-15-110-010-0000 20-15-110-010-0000 20-15-110-010-0000 20-15-110-010-0000 20-15-110-010-0000 20-15-110-010-0000 20-15-110-010-0000 20-15-110-010-0000 20-15-110-010-0000 20-15-110-010-0000 20-15-110-010-0000 20-15-110-010-0000 20-15-110-010-0000 20-15-110-010-0000 20-15-110-010-0000 20-15-110-010-0000 20-15-110-010-0000 20-15-110-010-0000 20-15-110-010-0000 20-15-110-010-0000 20-15-110-0000 20-15-110-0000 20-15-110-0000 20-15-110-0000 | 615 E 63RD ST 5743 S PRAIRIE AVE 5800 S PRINCETON AVE 5831 S HALSTED ST 5839 S HALSTED ST 5529 S STEWART AVE 6125 S STEWART AVE 6125 S STEWART AVE 5756 S PERRY AVE 5814 S CALUMET AVE 5814 S PRINCETON AVE 5815 S PRINCETON AVE 5815 S PRINCETON AVE 5816 S PRINCETON AVE 5810 S ASHLAND AVE 5810 S LANGLEY AVE 682 E 63RD ST 330 W 59TH PL 5001 S ASHLAND AVE 5049 S ASHLAND AVE 5114 W 51ST ST 5015 S ANGAMON ST 5321 S ABERDEEN ST 5202 S SANGAMON ST 5321 S ABERDEEN ST 5202 S SANGAMON ST 5325 S SANGAMON ST 5338 S HALSTED ST 5338 S HALSTED ST 5338 S HALSTED ST 5101 S MAY ST 1110 W 51ST ST 5102 S CARPENTER ST 5103 S MAY ST 5105 S CARPENTER ST 5105 S CARPENTER ST 5105 S CARPENTER ST 5333 S HALSTED ST 5334 S WARSSH AVE 5991 S WARASSH AVE 5920 W 51ST PL 5118 S HALSTED ST | Owned by City Ow | | B3-3 RM-5 RS-3 C1-2 M1-2 RS-3 RS-3 RS-3 RS-3 RS-3 RS-3 RS-3 RS-3 | 20 WOODLAWN 20 WASHINGTON PARK 20 ENGLEWOOD 20 NEW CITY | Unverified | | - |
| 20-22-204-004-0000 20-15-117-009-0000 20-16-100-026-0000 20-16-100-026-0000 20-16-120-008-0000 20-16-120-008-0000 20-16-120-008-0000 20-16-415-012-0000 20-16-415-012-0000 20-16-415-012-0000 20-16-413-013-0000 20-16-413-007-0000 20-16-418-007-0000 20-16-418-007-0000 20-16-418-007-0000 20-16-418-007-0000 20-16-418-007-0000 20-16-418-007-0000 20-16-418-007-0000 20-16-418-007-0000 20-16-418-007-0000 20-16-418-007-0000 20-16-418-007-0000 20-16-418-007-0000 20-16-418-001-0000 20-16-418-018-0000 20-16-418-018-0000 20-16-418-018-0000 20-111-008-0000 20-08-112-018-0000 20-08-112-018-0000 20-08-112-018-0000 20-08-112-018-0000 20-08-112-018-0000 20-08-118-018-018-018-018-018-018-018-018 | 615 E 63RD ST 5743 S PRAIRIE AVE 5800 S PRINCETON AVE 5831 S HALSTED ST 5839 S HALSTED ST 5529 S STEWART AVE 6125 S STEWART AVE 5756 S PERRY AVE 5814 S CALUMET AVE 5814 S CALUMET AVE 5824 S LOWE AVE 5822 S PRINCETON AVE 5834 S LOWE AVE 5822 S PRINCETON AVE 5834 I W 59TH PL 6139 S PRINCETON AVE 5845 S PRINCETON AVE 5851 S PRINCETON AVE 5852 S P | Owned by City Ow | | B3-3 RM-5 RS-3 C1-2 M1-2 RS-3 RS-3 RS-3 RS-3 RS-3 RS-3 RS-3 RS-3 | 20 WOODLAWN 20 WASHINGTON PARK 20 ENGLEWOOD 20 WOODLAWN 20 WOODLAWN 20 WOODLAWN 20 WOODLAWN 20 ENGLEWOOD 20 NEW CITY 2 | Unverified | | - |
| 20-22-204-004-0000 20-15-117-009-0000 20-16-100-026-0000 20-16-100-026-0000 20-16-120-008-0000 20-16-120-008-0000 20-16-120-008-0000 20-16-415-012-0000 20-16-415-012-0000 20-16-415-012-0000 20-16-413-013-0000 20-16-413-007-0000 20-16-418-007-0000 20-16-418-007-0000 20-16-418-007-0000 20-16-418-007-0000 20-16-418-007-0000 20-16-418-007-0000 20-16-418-007-0000 20-16-418-007-0000 20-16-418-007-0000 20-16-418-007-0000 20-16-418-007-0000 20-16-418-007-0000 20-16-418-001-0000 20-16-418-018-0000 20-16-418-018-0000 20-16-418-018-0000 20-111-008-0000 20-08-112-018-0000 20-08-112-018-0000 20-08-112-018-0000 20-08-112-018-0000 20-08-112-018-0000 20-08-118-018-018-018-018-018-018-018-018 | 615 E 63RD ST 5743 S PRAIRIE AVE 5800 S PRINCETON AVE 5831 S HALSTED ST 5839 S HALSTED ST 5529 S STEWART AVE 6125 S STEWART AVE 6125 S STEWART AVE 5756 S PERRY AVE 5814 S CALUMET AVE 5814 S PRINCETON AVE 5815 S PRINCETON AVE 5815 S PRINCETON AVE 5816 S PRINCETON AVE 5810 S ASHLAND AVE 5810 S LANGLEY AVE 682 E 63RD ST 330 W 59TH PL 5001 S ASHLAND AVE 5049 S ASHLAND AVE 5114 W 51ST ST 5015 S ANGAMON ST 5321 S ABERDEEN ST 5202 S SANGAMON ST 5321 S ABERDEEN ST 5202 S SANGAMON ST 5325 S SANGAMON ST 5338 S HALSTED ST 5338 S HALSTED ST 5338 S HALSTED ST 5101 S MAY ST 1110 W 51ST ST 5102 S CARPENTER ST 5103 S MAY ST 5105 S CARPENTER ST 5105 S CARPENTER ST 5105 S CARPENTER ST 5333 S HALSTED ST 5334 S WARSSH AVE 5991 S WARASSH AVE 5920 W 51ST PL 5118 S HALSTED ST | Owned by City Ow | | B3-3 RM-5 RS-3 C1-2 M1-2 RS-3 RS-3 RS-3 RS-3 RS-3 RS-3 RS-3 RS-3 | 20 WOODLAWN 20 WASHINGTON PARK 20 ENGLEWOOD 20 NEW CITY | Unverified | | - |
| 20-22-204-004-0000 20-15-117-009-0000 20-16-117-009-0000 20-16-100-026-0000 20-16-100-026-0000 20-16-120-008-0000 20-16-120-008-0000 20-16-415-012-0000 20-16-415-012-0000 20-16-415-012-0000 20-16-413-0000 20-16-413-0000 20-16-413-007-0000 20-16-418-007-0000 20-16-418-007-0000 20-16-418-007-0000 20-16-418-007-0000 20-16-418-007-0000 20-16-418-007-0000 20-16-418-007-0000 20-16-418-007-0000 20-16-418-001-0000 20-16-418-001-0000 20-16-418-001-0000 20-16-418-001-0000 20-16-418-001-0000 20-16-418-001-0000 20-16-418-001-0000 20-16-418-001-0000 20-16-418-001-0000 20-16-418-001-0000 20-16-418-001-0000 20-16-418-001-0000 20-16-418-001-0000 20-16-418-001-0000 20-16-418-001-0000 20-16-418-011-0000 20-16-418-011-0000 20-16-418-011-0000 20-16-418-011-0000 20-16-418-011-0000 20-16-418-011-0000 20-16-418-011-0000 20-16-418-011-0000 20-16-418-011-0000 20-16-418-011-0000 20-16-418-011-0000 20-16-418-011-0000 20-16-418-011-0000 20-16-418-011-0000 20-16-418-011-0000 20-16-418-011-0000 20-16-418-011-0000 20-16-418-011-0000 20-16-418-011-0000 20-16-418-011-0000 20-16-418-011-0000 20-16-418-011-0000 20-16-418-011-0000 20-16-418-011-0000 20-16-418-011-0000 20-16-418-011-0000 20-16-418-011-0000 20-16-418-011-0000 20-16-418-011-0000 20-16-418-011-0000 20-16-418-011-0000 20-16-418-011-0000 20-16-418-011-0000 20-16-418-011-0000 20-16-418-011-0000 20-16-418-011-0000 20-16-418-011-0000 20-16-418-011-0000 20-16-418-0000 20-16-418-0000 20-16-418-0000 20-16-418-0000 20-16-418-0000 20-16-418-0000 20-16-418-0000 20-16-418-0000 20-16-418-0000 20-16-418-0000 20-16-418-0000 20-16-418-0000 20-16-418-0000 20-16-418-0000 20-16-418-0000 20-16-418-0000 20-16-418-0000 20-16-418-0000 20-16-418-0000 20-16-418-0000 20-16-418-0000 20-16-418-0000 20-16-418-0000 20-16-418-0000 20-16-418-0000 20-16-418-0000 20-16-418-0000 20-16-418-0000 20-16-418-0000 20-16-418-0000 20-16-418-0000 20-16-418-0000 20-16-418-0000 20-16-418-0000 20-16-418-0000 20-16-418-0000 20-16-418-0000 20-16-418-0000 20-16-418-00000 20-16-418-0000 20-16-418-0000 20-16-418-0000 20-16-418-0000 20 | 615 E 63RD ST 5743 S PRAIRIE AVE 5800 S PRINCETON AVE 5831 S HALSTED ST 5839 S HALSTED ST 5529 S STEWART AVE 6125 S STEWART AVE 5756 S PERRY AVE 5814 S CALUMET AVE 5814 S CALUMET AVE 5824 S LOWE AVE 5822 S PRINCETON AVE 5834 S LOWE AVE 5822 S PRINCETON AVE 5834 I W 59TH PL 6139 S PRINCETON AVE 5845 S PRINCETON AVE 5851 S PRINCETON AVE 5852 S P | Owned by City Ow | | B3-3 RM-5 RS-3 C1-2 M1-2 RS-3 RS-3 RS-3 RS-3 RS-3 RS-3 RS-3 RS-3 | 20 WOODLAWN 20 WASHINGTON PARK 20 ENGLEWOOD 20 WOODLAWN 20 WOODLAWN 20 WOODLAWN 20 WOODLAWN 20 ENGLEWOOD 20 NEW CITY 2 | Unverified | | - |
| 20-22-204-004-0000 20-15-117-009-0000 20-16-100-026-0000 20-16-100-026-0000 20-16-120-008-0000 20-16-120-008-0000 20-16-120-008-0000 20-16-129-004-0000 20-16-129-004-0000 20-15-123-013-0000 20-16-102-007-0000 20-16-102-007-0000 20-16-402-005-0000 20-16-418-007-0000 20-16-418-007-0000 20-16-418-007-0000 20-16-418-007-0000 20-16-418-007-0000 20-16-418-007-0000 20-16-407-020-0000 20-16-407-020-0000 20-16-407-019-0000 20-08-124-001-0000 20-08-124-001-0000 20-08-124-001-0000 20-08-125-041-0000 20-08-106-002-0000 20-08-106-002-0000 20-08-106-002-0000 20-08-412-001-0000 20-08-412-001-0000 20-08-412-001-0000 20-08-412-001-0000 20-08-412-001-0000 20-08-412-001-0000 20-08-412-001-0000 20-08-412-001-0000 20-08-412-001-0000 20-08-412-001-0000 20-08-412-001-0000 20-08-412-001-0000 20-08-412-001-0000 20-08-412-001-0000 20-08-412-001-0000 20-08-412-001-0000 20-08-412-001-0000 20-08-412-001-0000 20-08-412-001-0000 20-08-412-001-0000 20-08-412-001-0000 20-08-412-001-0000 20-08-412-001-0000 20-08-412-001-0000 20-08-412-001-0000 20-08-412-001-0000 20-08-412-001-0000 20-08-412-001-0000 20-08-412-001-0000 20-08-412-001-0000 20-08-412-001-0000 20-08-412-001-0000 20-08-412-001-0000 20-08-412-001-0000 20-08-412-001-0000 20-08-412-001-0000 20-08-412-001-0000 20-08-412-001-0000 20-08-412-001-0000 20-08-412-001-0000 20-08-412-001-0000 20-08-412-001-0000 20-08-412-001-0000 20-08-412-001-0000 20-08-412-001-0000 20-08-412-001-0000 20-08-412-001-0000 20-08-412-001-0000 20-08-412-001-0000 20-08-412-001-0000 20-08-412-001-0000 20-08-412-001-0000 20-08-412-001-0000 20-08-412-001-0000 20-08-412-001-0000 20-08-412-001-0000 20-08-412-001-0000 20-08-412-001-0000 20-08-412-001-0000 20-08-412-001-0000 20-08-412-001-0000 20-08-412-001-0000 20-08-412-001-0000 20-08-412-001-0000 20-08-412-001-0000 20-08-412-001-0000 20-08-412-001-0000 20-08-412-001-0000 20-08-412-001-0000 20-08-412-001-0000 20-08-412-001-0000 20-08-412-001-0000 20-08-412-001-0000 20-08-412-001-0000 20-08-412-001-0000 20-08-412-001-0000 20-08-412-001-0000 20-08-412-001-0000 20-08-412-000 | 615 E 63RD ST 5743 S PRAIRIE AVE 5800 S PRINCETON AVE 5831 S HALSTED ST 5839 S HALSTED ST 5529 S STEWART AVE 5756 S PERNY AVE 5814 S CALUMET ON 5814 S CALUMET ON 5814 S CALUMET ON 5815 S PRINCETON AVE 5814 S CALUMET ON 5815 S PRINCETON AVE 5814 S CALUMET ON 5815 S PRINCETON AVE 5816 S FOR ST 5816 S FOR ST 5816 S FOR ST 5816 S S S FOR ST 5817 S T S S S S S S S S S S S S S S S S S | Owned by City Ow | | B3-3 RM-5 RS-3 C1-2 M1-2 RS-3 RS-3 RS-3 RS-3 RS-3 RS-3 RS-3 RS-3 | 20 WOODLAWN 20 WASHINGTON PARK 20 ENGLEWOOD 20 WASHINGTON PARK 20 ENGLEWOOD 20 WOODLAWN 20 WOODLAWN 20 ENGLEWOOD 20 NEW CITY 20 NEW | Unverified | | - |

| 20-08-130-003-0000 | 5007 S THROOP ST 5012 S ELIZABETH ST | Owned by City | - | RS-3 RS-3 | 20 NEW CITY 20 NEW CITY | Unverified Unverified | - |
|------------------------------------------|--------------------------------------------|--------------------------------|---|--------------|------------------------------------------|------------------------------------------|--------------|
| 20-08-130-023-0000 20-22-230-040-0000 | 712 E 67TH ST | Owned by City Owned by City | - | RT-4 | 20 WOODLAWN | Unverified | |
| 20-21-204-020-0000 | 6422 S HARVARD AVE | Owned by City | | RT-4 | 20 ENGLEWOOD | Unverified | |
| 20-22-205-003-0000 | 645 E 63RD ST | Owned by City | - | B3-3 | 20 WOODLAWN | Unverified | |
| 20-22-207-026-0000 | 6326 S COTTAGE GROVE AVE | Owned by City | - | B3-3 | 20 WOODLAWN | Unverified | |
| 20-22-209-030-0000 | 6438 S EBERHART AVE | Owned by City | - | RT-4 | 20 WOODLAWN | Unverified | |
| 20-15-312-008-0000 | 6141 S STATE ST | Owned by City | - | M1-2 | 20 WASHINGTON PARK | Unverified | |
| 20-16-302-014-0000 | 5938 S WALLACE ST | Owned by City | - | M1-2 | 20 ENGLEWOOD | Unverified | |
| 20-15-312-030-0000 | 6136 S STATE ST | Owned by City | - | M1-2 | 20 GREATER GRAND CROSSING | Unverified | - |
| 20-14-412-022-0000 | 1200 E 63RD ST | Owned by City | - | PD 723 | 20 WOODLAWN | Unverified | - |
| 20-14-317-006-0000 | 6225 S GREENWOOD AVE | Owned by City | - | RM-5 RS-3 | 20 WOODLAWN | Unverified | - |
| 20-16-313-016-0000 | 511 W 60TH PL | Owned by City | - | RT-4 | 20 ENGLEWOOD | Unverified | 6/18/1985 - |
| 20-21-121-022-0000 20-21-113-033-0000 | 6512 S STEWART AVE 6448 S EGGLESTON AVE | Owned by City Owned by City | - | RT-4 | 20 ENGLEWOOD 20 ENGLEWOOD | Verified Unverified | 0/16/1965 - |
| 20-21-113-033-0000 | 6411 S NORMAL BLVD | Owned by City | | RT-4 | 20 ENGLEWOOD 20 ENGLEWOOD | Unverified | |
| 20-21-113-004-0000 | 6351 S NORMAL BLVD | Owned by City | | RT-4 | 20 ENGLEWOOD 20 ENGLEWOOD | Unverified | |
| 20-21-104-017-0000 | 6334 S PARNELL AVE | Owned by City | _ | RT-4 | 20 ENGLEWOOD | Unverified | _ |
| 20-16-322-009-0000 | 523 W 62ND ST | Owned by City | _ | RS-3 | 20 ENGLEWOOD | Unverified | _ |
| 20-16-316-031-0000 | 502 W 61ST PL | Owned by City | | RS-3 | 20 ENGLEWOOD | Unverified | _ |
| 20-14-409-009-0000 | 6147 S KENWOOD AVE | Owned by City | - | RM-5 | 20 WOODLAWN | Partially Verified | 6/29/1971 - |
| 20-22-212-008-0000 | 6421 S ST LAWRENCE AVE | Owned by City | - | RT-4 | 20 WOODLAWN | Verified | 1/9/2006 - |
| 20-23-115-018-0000 | 6553 S INGLESIDE AVE | Owned by City | - | RT-4 | 20 WOODLAWN | Partially Verified | - |
| 20-23-218-012-0000 | 1437 E 65TH PL | Owned by City | - | RM-5 | 20 WOODLAWN | Partially Verified | |
| 20-23-106-014-0000 | 6411 S ELLIS AVE | Owned by City | - | RT-4 | 20 WOODLAWN | Partially Verified | |
| 20-16-309-009-0000 | 639 W 60TH ST | Owned by City | - | RS-3 | 20 ENGLEWOOD | Partially Verified | |
| 20-16-301-050-0000 | 5956 S LOWE AVE | Owned by City | - | RS-3 | 20 ENGLEWOOD | Partially Verified | - |
| 20-23-106-046-0000 | 6336 S GREENWOOD AVE | Owned by City | - | RT-4 | 20 WOODLAWN | Partially Verified | |
| 20-08-430-032-0000 20-15-417-001-0000 | 811 W 54TH PL | Owned by City | | B3-2 | 20 NEW CITY | Verified | 6/27/2005 - |
| | 6201 S VERNON AVE 6519 S NORMAL BLVD | Owned by City | - | RM-5 RT-4 | 20 WOODLAWN | Unverified | |
| 20-21-121-010-0000 20-21-111-007-0000 | 6404 S PARNELL AVE | Owned by City Owned by City | - | RT-4 | 20 ENGLEWOOD 20 ENGLEWOOD | Partially Verified Partially Verified | - |
| 20-21-111-007-0000 | 805 W 63RD ST | Owned by City | - | C1-2 | 20 ENGLEWOOD 20 ENGLEWOOD | Partially Verified | - |
| 20-16-314-033-0000 | 400 W 60TH ST | Owned by City | - | RS-3 | 20 ENGLEWOOD 20 ENGLEWOOD | Partially Verified | |
| 20-08-419-003-0000 | 5305 S MORGAN ST | Owned by City | _ | RS-3 | 20 NEW CITY | Verified Verified | 10/16/2000 - |
| 20-08-427-033-0000 | 918 W 54TH PL | Owned by City | _ | RS-3 | 20 NEW CITY | Verified | 9/10/2004 - |
| 20-09-317-024-0000 | 5300 S UNION AVE | Owned by City | | RS-3 | 20 NEW CITY | Verified | 1/24/2005 - |
| 20-16-220-027-0000 | 5740 S LAFAYETTE AVE | Owned by City | - | RS-3 | 20 WASHINGTON PARK | Verified | 8/14/1998 - |
| 20-16-212-019-0000 | 5726 S LA SALLE ST | Owned by City | - | RS-3 | 20 ENGLEWOOD | Verified | 6/21/1977 - |
| 20-08-409-029-0000 | 5214 S ABERDEEN ST | Owned by City | - | RS-3 | 20 NEW CITY | Verified | 1/7/1998 - |
| 20-23-218-002-0000 | 1400 E 65TH PL | Owned by City | - | RM-5 | 20 WOODLAWN | Unverified | |
| 20-23-212-025-0000 | 6449 S KIMBARK AVE | Owned by City | - | RS-2 | 20 WOODLAWN | Unverified | |
| 20-23-106-001-0000 | 1017 E 63RD ST | Owned by City | - | PD 723 | 20 WOODLAWN | Unverified | - |
| 20-08-305-009-0000 | 1301 W 51ST ST | Owned by City | - | B3-2 | 20 NEW CITY | Verified | 2/18/2004 - |
| 20-15-113-035-0000 | 5748 S WABASH AVE | Owned by City | - | RT-4 | 20 WASHINGTON PARK | Unverified | |
| 20-15-117-001-0000 | 5701 S PRAIRIE AVE | Owned by City | - | RM-5 | 20 WASHINGTON PARK | Unverified | - |
| 20-15-117-010-0000 | 5747 S PRAIRIE AVE | Owned by City | - | B3-3 | 20 WASHINGTON PARK | Unverified | - |
| 20-16-215-022-0000 | 5728 S STATE ST | Owned by City | - | C1-2 | 20 WASHINGTON PARK | Unverified | - |
| 20-16-100-027-0000 | 5633 S HALSTED ST | Owned by City | - | C1-2 | 20 ENGLEWOOD | Unverified | - |
| 20-16-101-018-0000 20-16-200-005-0000 | 5549 S EMERALD AVE 5523 S STEWART AVE | Owned by City Owned by City | - | RS-3 RS-3 | 20 ENGLEWOOD 20 ENGLEWOOD | Unverified Unverified | - |
| 20-15-118-006-0000 | 5719 S CALUMET AVE | Owned by City | - | RM-5 | 20 WASHINGTON PARK | Unverified | |
| 20-15-313-058-0000 | 6670 S MICHIGAN AVE | Owned by City | | RS-3 | 20 GREATER GRAND CROSSING | Unverified | |
| 20-15-123-007-0000 | 5831 S PRAIRIE AVE | Owned by City | _ | RM-5 | 20 WASHINGTON PARK | Unverified | _ |
| 20-15-405-007-0000 | 6000 S CHAMPLAIN AVE | Owned by City | | RM-5 | 20 WOODLAWN | Unverified | _ |
| 20-16-221-050-0000 | 5754 S STATE ST | Owned by City | - | C1-2 | 20 WASHINGTON PARK | Unverified | _ |
| 20-16-112-010-0000 | 5735 S HALSTED ST | Owned by City | - | C1-2 | 20 ENGLEWOOD | Unverified | |
| 20-15-421-032-0000 | 658 E 63RD ST | Owned by City | - | B3-3 | 20 WOODLAWN | Unverified | |
| 20-16-100-009-0000 | 5527 S HALSTED ST | Owned by City | - | B3-2 | 20 ENGLEWOOD | Unverified | - |
| 20-08-124-041-0000 | 5038 S JUSTINE ST | Owned by City | - | RT-4 | 20 NEW CITY | Unverified | |
| 20-08-124-044-0000 | 5046 S JUSTINE ST | Owned by City | - | RT-4 | 20 NEW CITY | Unverified | |
| 20-08-125-038-0000 | 1522 W 51ST ST | Owned by City | - | B3-2 | 20 NEW CITY | Unverified | - |
| 20-15-109-053-0000 | 5650 S INDIANA AVE | Owned by City | - | RM-5 | 20 WASHINGTON PARK | Unverified | - |
| 20-08-102-048-0000 | 4758 S BISHOP ST | Owned by City | | RT-4 | 20 NEW CITY | Unverified Unverified | |
| 20-08-307-001-0000 20-08-309-038-0000 | 1221 W 51ST ST 5244 S LAFLIN ST | Owned by City | - | B3-2 RS-3 | 20 NEW CITY 20 NEW CITY | Unverified | - |
| 20-08-409-022-0000 | 5257 S MAY ST | Owned by City Owned by City | | RS-3 | 20 NEW CITY | Unverified | |
| 20-15-309-032-0000 | 236 E 61ST ST | Owned by City | - | B3-2 | 20 WASHINGTON PARK | Unverified | |
| 20-09-301-005-0000 | 5117 S EMERALD AVE | Owned by City | | RS-3 | 20 NEW CITY | Unverified | |
| 20-09-301-024-0000 | 5110 S UNION AVE | Owned by City | | RS-3 | 20 NEW CITY | Unverified | _ |
| 20-08-313-042-0000 | 5346 S LAFLIN ST | Owned by City | - | RS-3 | 20 NEW CITY | Unverified | - |
| 20-08-317-035-0000 | 5440 S LAFLIN ST | Owned by City | - | RS-3 | 20 NEW CITY | Unverified | - |
| 20-08-426-006-0000 | 5415 S CARPENTER ST | Owned by City | - | RS-3 | 20 NEW CITY | Unverified | - |
| 20-08-401-034-0000 | 5128 S ABERDEEN ST | Owned by City | - | RS-3 | 20 NEW CITY | Unverified | - |
| 20-08-215-039-0000 | 5040 S ABERDEEN ST | Owned by City | - | RS-3 | 20 NEW CITY | Unverified | - |
| 20-08-129-008-0000 | 5015 S ADA ST | Owned by City | - | RS-3 | 20 NEW CITY | Unverified | - |
| 20-08-129-023-0000 | 5010 S THROOP ST | Owned by City | - | RS-3 | 20 NEW CITY | Unverified | = = |
| 20-15-124-029-0000 | 5842 S DR MARTIN LUTHER KING JR DR | Owned by City | - | RM-5 | 20 WASHINGTON PARK | Unverified | - |
| 20-15-102-016-0000 | 5520 S INDIANA AVE 227 E 55TH PL | Owned by City | - | RM-5 RM-5 | 20 WASHINGTON PARK 20 WASHINGTON PARK | Unverified | - |
| 20-15-105-012-0000 | | Owned by City | - | | | Unverified Unverified | - |
| 20-08-129-029-0000 20-08-129-037-0000 | 5026 S THROOP ST 1324 W 51ST ST | Owned by City Owned by City | | RS-3 B3-2 | 20 NEW CITY 20 NEW CITY | Unverified | |
| 20-08-303-036-0000 | 5134 S LOOMIS BLVD | Owned by City | _ | RT-4 | 20 NEW CITY | Unverified | - |
| 20-08-130-002-0000 | 5005 S THROOP ST | Owned by City | _ | RS-3 | 20 NEW CITY | Unverified | - |
| 20-08-130-006-0000 | 5015 S THROOP ST | Owned by City | - | RS-3 | 20 NEW CITY | Unverified | - |
| 20-15-304-012-0000 | 5949 S PRAIRIE AVE | Owned by City | - | RM-5 | 20 WASHINGTON PARK | Unverified | - |
| 20-15-304-030-0000 | 5925 S CALUMET AVE | Owned by City | - | RM-5 | 20 WASHINGTON PARK | Unverified | = = |
| 20-09-300-012-0000 | 5131 S HALSTED ST | Owned by City | - | C1-2 | 20 NEW CITY | Unverified | - |
| 20-09-300-014-0000 | 5137 S HALSTED ST | Owned by City | - | C1-2 | 20 NEW CITY | Unverified | - |
| 20-22-406-014-0000 | 6743 S EVANS AVE | Owned by City | - | RS-3 | 20 WOODLAWN | Unverified | - |
| 20-22-213-007-0000 | 6421 S CHAMPLAIN AVE | Owned by City | - | RT-4 | 20 WOODLAWN | Unverified | - |
| 20-22-222-050-0000 | 6530 S EVANS AVE | Owned by City | - | RT-4 | 20 WOODLAWN | Unverified | - |
| 20-16-212-003-0000 | 5711 S WENTWORTH AVE | Owned by City | - | C1-1 | 20 ENGLEWOOD | Partially Verified | = = |
| 20-14-317-007-0000 | 6233 S GREENWOOD AVE | Owned by City | - | RM-5 | 20 WOODLAWN | Unverified | = = |
| 20-15-311-011-0000 | 344 E 61ST ST | Owned by City | - | B2-1 | 20 WASHINGTON PARK | Partially Verified | - |
| 20-16-313-010-0000 | 535 W 60TH PL | Owned by City | - | RS-3 | 20 ENGLEWOOD | Unverified | - |
| 20-16-314-011-0000 20-16-309-020-0000 | 423 W 60TH PL 601 W 60TH ST | Owned by City Owned by City | - | RS-3 RS-3 | 20 ENGLEWOOD 20 ENGLEWOOD | Unverified Partially Verified | - |
| 20-16-302-006-0000 | 5937 S LOWE AVE | Owned by City | _ | M1-2 | 20 ENGLEWOOD 20 ENGLEWOOD | Unverified | - |
| | | o o y city | | | | | |
| 20-22-202-022-0000 | 6316 S RHODES AVE | Owned by City | - | RT-4 | 20 WOODLAWN | Unverified | - |
| 20-22-202-022-0000 20-21-120-012-0000 | 6316 S RHODES AVE 530 W 65TH PL | Owned by City Owned by City | - | RT-4 | 20 WOODLAWN 20 ENGLEWOOD | Unverified Verified | 10/4/1976 - |

| 20-21-121-011-0000 | 6521 S NORMAL BLVD | Owned by City | - | RT-4 | 20 ENGLEWOOD | Unverified | - |
|--------------------------------------------------------------------------------------------------------------------------------------------------------|------------------------------------------------------------------------------------------------------------------------|----------------------------------------------------------------------------------------------------|---|--------------------------------------|------------------------------------------------------------------------------|------------------------------------------------------|---------------------------------------|
| 20-21-112-038-0000 | 512 W 65TH ST | Owned by City | - | RT-4 | 20 ENGLEWOOD | Unverified | |
| 20-21-114-009-0000 | 6425 S EGGLESTON AVE | Owned by City | - | RT-4 | 20 ENGLEWOOD | Unverified | |
| 20-21-105-009-0000 | 6331 S PARNELL AVE | Owned by City | - | RT-4 | 20 ENGLEWOOD 20 ENGLEWOOD | Unverified Unverified | - |
| 20-16-319-020-0000 | 546 W 62ND ST | Owned by City | - | RS-3 RS-3 | | | - |
| 20-16-320-025-0000 20-07-229-039-0000 | 6144 S STEWART AVE 5034 S MARSHFIELD AVE | Owned by City Owned by City | - | RS-3 | 20 ENGLEWOOD 20 NEW CITY | Unverified Unverified | - |
| 20-15-408-022-0000 | 6142 S VERNON AVE | Owned by City | - | RM-5 | 20 WOODLAWN | Verified | 7/30/1996 - |
| 20-15-105-011-0000 | 225 E 55TH PL | Owned by City | | RM-5 | 20 WASHINGTON PARK | Verified | 3/22/1991 - |
| 20-16-405-055-0000 | 37 W 59TH ST | Owned by City | _ | C1-2 | 20 WASHINGTON PARK | Verified | 12/21/2006 - |
| 20-09-316-002-0000 | 5305 S HALSTED ST | Owned by City | _ | C1-2 | 20 NEW CITY | Verified | 1/16/2002 - |
| 20-23-105-066-0000 | 6452 S INGLESIDE AVE | Owned by City | - | RT-4 | 20 WOODLAWN | Partially Verified | |
| 20-23-109-036-0000 | 6458 S UNIVERSITY AVE | Owned by City | - | RT-4 | 20 WOODLAWN | Partially Verified | _ |
| 20-23-101-008-0000 | 6311 S MARYLAND AVE | Owned by City | - | B3-3 | 20 WOODLAWN | Partially Verified | - |
| 20-23-101-031-0000 | 6340 S DREXEL AVE | Owned by City | - | RM-5 | 20 WOODLAWN | Partially Verified | - |
| 20-16-309-019-0000 | 605 W 60TH ST | Owned by City | - | RS-3 | 20 ENGLEWOOD | Partially Verified | - |
| 20-23-105-008-0000 | 6342 S INGLESIDE AVE | Owned by City | - | RT-4 | 20 WOODLAWN | Partially Verified | |
| 20-23-204-003-0000 | 6402 S BLACKSTONE AVE | Owned by City | - | PD 894 | 20 WOODLAWN | Verified | 10/22/1979 - |
| 20-14-316-028-0000 | 1022 E 63RD ST | Owned by City | - | PD 723 | 20 WOODLAWN | Partially Verified | - |
| 20-14-316-031-0000 | 6208 S GREENWOOD AVE | Owned by City | - | RM-5 | 20 WOODLAWN | Partially Verified | - |
| 20-21-114-030-0000 | 6440 S STEWART AVE | Owned by City | - | RT-4 | 20 ENGLEWOOD | Partially Verified | - |
| 20-21-113-007-0000 | 6419 S NORMAL BLVD | Owned by City | - | RT-4 | 20 ENGLEWOOD | Partially Verified | |
| 20-21-113-006-0000 | 6417 S NORMAL BLVD | Owned by City | - | RT-4 | 20 ENGLEWOOD | Partially Verified | - |
| 20-21-111-006-0000 | 6402 S PARNELL AVE | Owned by City | - | RT-4 | 20 ENGLEWOOD | Partially Verified | |
| 20-08-116-014-0000 | 4941 S ASHLAND AVE | Owned by City | - | B3-2 | 20 NEW CITY | Verified | 2/18/2004 - |
| 20-16-313-028-0000 | 526 W 61ST ST | Owned by City | - | RS-3 | 20 ENGLEWOOD | Partially Verified | 7/24/4070 |
| 20-14-308-036-0000 20-23-211-046-0000 | 6156 S INGLESIDE AVE 6550 S KIMBARK AVE | Owned by City | - | RM-5 RS-2 | 20 WOODLAWN 20 WOODLAWN | Verified Verified | 7/31/1978 - |
| | | Owned by City | - | RS-3 | | Verified | 4/13/2001 - 7/31/1992 - |
| 20-09-309-045-0000 20-22-227-020-0000 | 5252 S UNION AVE 532 E 67TH ST | Owned by City Owned by City | - | RT-4 | 20 NEW CITY 20 WOODLAWN | Verified | 9/19/2000 - |
| 20-23-105-027-0000 | 6431 S INGLESIDE AVE | Owned by City | - | RT-4 | 20 WOODLAWN | Unverified | 5/15/2000 - |
| 20-23-105-019-0000 | 6411 S INGLESIDE AVE | Owned by City | | RT-4 | 20 WOODLAWN | Unverified | |
| 20-23-104-055-0000 | 6408 S INGLESIDE AVE | Owned by City | _ | RT-4 | 20 WOODLAWN | Unverified | |
| 20-23-106-021-0000 | 6401 S ELLIS AVE | Owned by City | _ | RT-4 | 20 WOODLAWN | Unverified | _ |
| 20-23-109-026-0000 | 1115 E 64TH ST | Owned by City | _ | RT-4 | 20 WOODLAWN | Unverified | _ |
| 20-23-108-016-0000 | 6327 S WOODLAWN AVE | Owned by City | _ | B3-3 | 20 WOODLAWN | Unverified | _ |
| 20-23-108-008-0000 | 6320 S WOODLAWN AVE | Owned by City | - | PD 723 | 20 WOODLAWN | Unverified | _ |
| 20-08-204-037-0000 | 4844 S MAY ST | Owned by City | - | M2-2 | 20 NEW CITY | Verified | 2/19/2004 - |
| 20-16-411-026-0000 | 6022 S LA SALLE ST | Owned by City | - | RS-3 | 20 ENGLEWOOD | Unverified | - |
| 20-16-415-003-0000 | 6105 S STEWART AVE | Owned by City | - | RS-3 | 20 ENGLEWOOD | Unverified | - |
| 20-15-116-021-0000 | 5736 S PRAIRIE AVE | Owned by City | - | RM-5 | 20 WASHINGTON PARK | Unverified | - |
| 20-15-116-023-0000 | 5744 S PRAIRIE AVE | Owned by City | - | B3-3 | 20 WASHINGTON PARK | Unverified | - |
| 20-16-100-024-0000 | 5625 S HALSTED ST | Owned by City | - | C1-2 | 20 ENGLEWOOD | Unverified | |
| 20-16-101-037-0000 | 5651 S EMERALD AVE | Owned by City | - | RS-3 | 20 ENGLEWOOD | Unverified | |
| 20-16-121-017-0000 | 5800 S UNION AVE | Owned by City | - | RS-3 | 20 ENGLEWOOD | Unverified | - |
| 20-16-415-043-0000 | 334 W 61ST PL | Owned by City | - | RS-3 | 20 ENGLEWOOD | Unverified | - |
| 20-15-120-003-0000 | 5815 S WABASH AVE | Owned by City | - | RT-4 | 20 WASHINGTON PARK | Unverified | - |
| 20-15-122-022-0000 | 5804 S PRAIRIE AVE | Owned by City | - | B3-3 | 20 WASHINGTON PARK | Unverified | - |
| 20-15-122-024-0000 | 5810 S PRAIRIE AVE | Owned by City | - | RM-5 | 20 WASHINGTON PARK | Unverified | - |
| 20-15-314-075-0000 | 6141 S INDIANA AVE | Owned by City | - | RM-5 | 20 WASHINGTON PARK | Unverified | - |
| 20-15-316-017-0000 | 6231 S PRAIRIE AVE | Owned by City | - | RM-5 | 20 WASHINGTON PARK | Unverified | |
| 20-15-123-001-0000 | 301 E 58TH ST | Owned by City | - | B3-3 | 20 WASHINGTON PARK | Unverified | |
| 20-16-220-050-0000 | 5838 S LAFAYETTE AVE | Owned by City | - | RS-3 | 20 WASHINGTON PARK | Unverified | - |
| 20-15-402-013-0000 | 434 E 61ST ST | Owned by City | - | B2-1 | 20 WOODLAWN | Unverified | - |
| 20-16-221-047-0000 | 5825 S LAFAYETTE AVE | Owned by City | - | RS-3 | 20 WASHINGTON PARK | Unverified | |
| 20-15-405-029-0000 | 618 E 61ST ST | Owned by City | - | B2-1 | 20 WOODLAWN | Unverified | |
| 20-16-409-010-0000 | 333 W 60TH PL | Owned by City | - | RS-3 | 20 ENGLEWOOD | Unverified | |
| 20-16-100-019-0000 | 5605 S HALSTED ST | Owned by City | - | C2-2 RS-3 | 20 ENGLEWOOD | Unverified Unverified | - |
| 20-16-113-015-0000 20-08-125-040-0000 | 5737 S EMERALD AVE 1518 W 51ST ST | Owned by City | - | R3-3 B3-2 | 20 ENGLEWOOD 20 NEW CITY | Unverified | - |
| 20-08-123-040-0000 | 950 W GARFIELD BLVD | Owned by City Owned by City | - | RS-3 | 20 NEW CITY | Unverified | |
| 20-08-106-043-0000 | 4759 S THROOP ST | Owned by City | | RS-3 | 20 NEW CITY | Unverified | |
| 20-08-309-022-0000 | 5200 S LAFLIN ST | Owned by City | _ | RS-3 | 20 NEW CITY | Unverified | _ |
| 20-08-414-044-0000 | 5229 S GREEN ST | Owned by City | _ | RS-3 | 20 NEW CITY | Unverified | _ |
| 20-08-415-024-0000 | 5302 S MAY ST | Owned by City | | RS-3 | 20 NEW CITY | Unverified | _ |
| 20-08-131-045-0000 | 1200 W 51ST ST | Owned by City | - | B3-2 | 20 NEW CITY | Unverified | _ |
| 20-15-310-028-0000 | 6046 S CALUMET AVE | Owned by City | - | B2-1 | 20 WASHINGTON PARK | Unverified | - |
| 20-09-301-038-0000 | 5146 S UNION AVE | Owned by City | - | RS-3 | 20 NEW CITY | Unverified | - |
| 20-08-113-044-0000 | 4844 S THROOP ST | Owned by City | - | RS-3 | 20 NEW CITY | Unverified | |
| 20-08-319-009-0000 | 5421 S BISHOP ST | Owned by City | - | RS-3 | 20 NEW CITY | Unverified | - |
| 20-08-422-017-0000 | 829 W 53RD PL | Owned by City | - | RS-3 | 20 NEW CITY | Unverified | - |
| 20-15-106-015-0000 | 346 E 56TH ST | Owned by City | - | RM-5 | 20 WASHINGTON PARK | Unverified | - |
| 20-15-107-049-0000 | 5656 S WABASH AVE | Owned by City | - | RT-4 | 20 WASHINGTON PARK | Unverified | - |
| 20-08-401-028-0000 | 5108 S ABERDEEN ST | Owned by City | - | B3-2 | 20 NEW CITY | Unverified | - |
| 20-08-216-015-0000 | 5039 S ABERDEEN ST | Owned by City | - | RS-3 | 20 NEW CITY | Unverified | - |
| 20-08-116-026-0000 | 4916 S JUSTINE ST | Owned by City | - | RT-4 | 20 NEW CITY | Unverified | - |
| 20-09-316-017-0000 | 5343 S HALSTED ST | Owned by City | - | C1-2 | 20 NEW CITY | Unverified | - |
| 20-09-316-019-0000 | 5347 S HALSTED ST | Owned by City | - | C1-2 | 20 NEW CITY | Unverified | |
| 20-08-407-039-0000 | 5144 S HALSTED ST | Owned by City | - | B3-2 | 20 NEW CITY | Unverified | - |
| 20-08-129-026-0000 20-08-129-036-0000 | 5016 S THROOP ST 5044 S THROOP ST | Owned by City | - | RS-3 RS-3 | 20 NEW CITY 20 NEW CITY | Unverified Unverified | |
| 20-08-129-036-0000 | 5017 S THROOP ST | Owned by City Owned by City | _ | RS-3 | 20 NEW CITY 20 NEW CITY | Unverified | - |
| 20-08-130-024-0000 | 5014 S ELIZABETH ST | Owned by City | | RS-3 | 20 NEW CITY | Unverified | |
| 20-08-130-024-0000 | 1236 W 51ST ST | Owned by City | _ | B3-2 | 20 NEW CITY | Unverified | - |
| 20-15-305-004-0000 | 5905 S CALUMET AVE | Owned by City | _ | RM-5 | 20 WASHINGTON PARK | Unverified | - |
| 20-09-300-025-0000 | 5110 S EMERALD AVE | Owned by City | - | RS-3 | 20 NEW CITY | Unverified | - |
| 20-09-300-031-0000 | 5124 S EMERALD AVE | Owned by City | - | RS-3 | 20 NEW CITY | Unverified | - |
| 20-22-230-027-0000 | 6632 S EVANS AVE | Owned by City | - | RT-4 | 20 WOODLAWN | Unverified | - |
| 20-22-401-030-0000 | 6728 S RHODES AVE | Owned by City | - | RS-3 | 20 WOODLAWN | Verified | 7/5/2006 - |
| 20-22-215-024-0000 | 6434 S COTTAGE GROVE AVE | Owned by City | - | B3-3 | 20 WOODLAWN | Unverified | - |
| 20-22-229-042-0000 | 652 E 67TH ST | Owned by City | - | B3-2 | 20 WOODLAWN | Unverified | - |
| 20-15-317-031-0000 | 363 E 61ST ST | Owned by City | - | B1-2 | 20 WASHINGTON PARK | Unverified | - |
| 20 13 317 031 0000 | | Owned by City | - | RT-3.5 | 20 WASHINGTON PARK | Unverified | - |
| 20-15-317-002-0000 | 6119 S CALUMET AVE | | | RS-3 | 20 ENGLEWOOD | Unverified | |
| 20-15-317-002-0000 20-16-300-048-0000 | 716 W 60TH ST | Owned by City | | | | | |
| 20-15-317-002-0000 20-16-300-048-0000 20-21-116-035-0000 | 716 W 60TH ST 6544 S UNION AVE | Owned by City Owned by City | - | RT-4 | 20 ENGLEWOOD | Unverified | - |
| 20-15-317-002-0000 20-16-300-048-0000 20-21-116-035-0000 20-21-116-020-0000 | 716 W 60TH ST 6544 S UNION AVE 6547 S EMERALD AVE | Owned by City Owned by City Owned by City | - | RT-4 RT-4 | 20 ENGLEWOOD 20 ENGLEWOOD | Unverified | - - |
| 20-15-317-002-0000 20-16-300-048-0000 20-21-116-035-0000 20-21-116-020-0000 20-21-119-005-0000 | 716 W 60TH ST 6544 S UNION AVE 6547 S EMERALD AVE 519 W 65TH ST | Owned by City Owned by City Owned by City Owned by City | - | RT-4 RT-4 RT-4 | 20 ENGLEWOOD 20 ENGLEWOOD 20 ENGLEWOOD | Unverified Unverified | |
| 20-15-317-002-0000 20-16-300-048-0000 20-21-116-035-0000 20-21-116-020-0000 20-21-119-005-0000 20-21-113-018-0000 | 716 W 60TH ST 6544 S UNION AVE 6547 S EMERALD AVE 519 W 65TH ST 6453 S NORMAL BLVD | Owned by City Owned by City Owned by City Owned by City Owned by City | - | RT-4 RT-4 RT-4 RT-4 | 20 ENGLEWOOD 20 ENGLEWOOD 20 ENGLEWOOD 20 ENGLEWOOD | Unverified Unverified Unverified | |
| 20-15-317-002-0000 20-16-300-048-0000 20-21-116-035-0000 20-21-116-020-0000 20-21-119-005-0000 20-21-113-018-0000 20-21-113-028-0000 | 716 W 60TH ST 6544 S UNION AVE 6547 S EMERALD AVE 519 W 65TH ST 6453 S NORMAL BLVD 6430 S EGGLESTON AVE | Owned by City Owned by City Owned by City Owned by City Owned by City Owned by City | - | RT-4 RT-4 RT-4 RT-4 RT-4 | 20 ENGLEWOOD 20 ENGLEWOOD 20 ENGLEWOOD 20 ENGLEWOOD 20 ENGLEWOOD | Unverified Unverified Unverified Unverified | · · · · · · · · · · · · · · · · · · · |
| 20-15-317-002-0000 20-16-300-048-0000 20-21-116-035-0000 20-21-116-020-0000 20-21-119-005-0000 20-21-113-018-0000 | 716 W 60TH ST 6544 S UNION AVE 6547 S EMERALD AVE 519 W 65TH ST 6453 S NORMAL BLVD | Owned by City Owned by City Owned by City Owned by City Owned by City | - | RT-4 RT-4 RT-4 RT-4 | 20 ENGLEWOOD 20 ENGLEWOOD 20 ENGLEWOOD 20 ENGLEWOOD | Unverified Unverified Unverified | |

| 20-21-106-024-0000 | 6338 S EGGLESTON AVE | Owned by City | - | RT-4 | 20 ENGLEWOOD | Unverified | |
|------------------------------------------|--------------------------------------------|--------------------------------|---|------------------|------------------------------------------|----------------------------------|------------------------------|
| 20-21-104-016-0000 | 6311 S PARNELL AVE | Owned by City | - | PD 280 | 20 ENGLEWOOD | Unverified | |
| 20-21-105-030-0000 | 6328 S NORMAL BLVD | Owned by City | - | RT-4 | 20 ENGLEWOOD | Unverified | |
| 20-16-325-003-0000 20-09-112-027-0000 | 547 W ENGLEWOOD AVE 707 W 50TH ST | Owned by City Owned by City | Y | RS-3 RS-3 | 20 ENGLEWOOD 20 NEW CITY | Unverified Partially Verified | |
| 20-22-203-009-0000 | 555 E 63RD ST | Owned by City | | B3-3 | 20 WOODLAWN | Verified | 10/9/2001 - |
| 20-08-430-029-0000 | 808 W GARFIELD BLVD | Owned by City | - | B3-2 | 20 NEW CITY | Verified | 10/9/1998 - |
| 20-23-211-043-0000 | 6554 S KIMBARK AVE | Owned by City | - | RS-2 | 20 WOODLAWN | | - |
| 20-23-220-008-0000 | 1427 E 65TH PL | Owned by City | - | RM-5 | 20 WOODLAWN | Partially Verified | |
| 20-23-213-032-0000 | 6414 S DORCHESTER AVE | Owned by City | - | RS-2 | 20 WOODLAWN | Partially Verified | |
| 20-14-317-022-0000 | 6228 S UNIVERSITY AVE | Owned by City | - | RM-5 | 20 WOODLAWN | Partially Verified | |
| 20-14-416-001-0000 | 1417 E 62ND PL | Owned by City | - | B3-3 | 20 WOODLAWN | Partially Verified | |
| 20-08-214-021-0000 | 1150 W 51ST ST | Owned by City | - | B3-2 | 20 NEW CITY | Verified | 2/19/2004 - |
| 20-23-105-059-0000 20-20-223-030-0000 | 6436 S ELLIS AVE 6542 S HALSTED ST | Owned by City Owned by City | - | RT-4 B3-2 | 20 WOODLAWN 20 ENGLEWOOD | Verified Partially Verified | 4/7/1995 - |
| 20-21-122-009-0000 | 412 W 66TH ST | Owned by City | _ | RT-4 | 20 ENGLEWOOD | Partially Verified | _ |
| 20-21-120-014-0000 | 534 W 65TH PL | Owned by City | - | RT-4 | 20 ENGLEWOOD | Partially Verified | _ |
| 20-21-122-008-0000 | 433 W 65TH PL | Owned by City | - | RT-4 | 20 ENGLEWOOD | Partially Verified | _ |
| 20-21-112-001-0000 | 6403 S PARNELL AVE | Owned by City | - | RT-4 | 20 ENGLEWOOD | Partially Verified | |
| 20-16-317-033-0000 | 6120 S STEWART AVE | Owned by City | - | RS-3 | 20 ENGLEWOOD | Partially Verified | |
| 20-08-404-046-0000 | 904 W 51ST PL | Owned by City | - | RS-3 | 20 NEW CITY | Verified | 3/5/1998 - |
| 20-14-408-012-0000 | 6157 S KIMBARK AVE | Owned by City | - | RM-5 | 20 WOODLAWN | Partially Verified | |
| 20-14-408-011-0000 | 6153 S KIMBARK AVE | Owned by City | - | RM-5 | 20 WOODLAWN | Partially Verified | 10/15/1006 |
| 20-08-409-030-0000 20-23-220-001-0000 | 5216 S ABERDEEN ST 1401 E 65TH PL | Owned by City Owned by City | - | RS-3 RM-5 | 20 NEW CITY 20 WOODLAWN | Verified Verified | 10/15/1996 - 10/25/1996 - |
| 20-15-124-016-0000 | 5800 S DR MARTIN LUTHER KING JR DR | Owned by City | - | RM-5 | 20 WASHINGTON PARK | Verified | 1/12/1995 - |
| 20-16-210-038-0000 | 5756 S WELLS ST | Owned by City | _ | RS-3 | 20 ENGLEWOOD | Verified | 9/5/1979 - |
| 20-22-204-020-0000 | 6351 S ST LAWRENCE AVE | Owned by City | - | RT-4 | 20 WOODLAWN | Unverified | |
| 20-22-406-003-0000 | 6707 S EVANS AVE | Owned by City | - | RS-3 | 20 WOODLAWN | Unverified | _ |
| 20-23-213-002-0000 | 6407 S KENWOOD AVE | Owned by City | - | PD 456 | 20 WOODLAWN | Unverified | |
| 20-23-106-015-0000 | 6347 S ELLIS AVE | Owned by City | - | RT-4 | 20 WOODLAWN | Unverified | |
| 20-23-101-029-0000 | 6336 S DREXEL AVE | Owned by City | - | RM-5 | 20 WOODLAWN | Unverified | |
| 20-23-105-007-0000 | 6331 S INGLESIDE AVE | Owned by City | - | RT-4 | 20 WOODLAWN | Unverified | |
| 20-23-113-031-0000 | 6542 S DREXEL AVE | Owned by City | - | RT-4 | 20 WOODLAWN | Unverified | |
| 20-14-316-029-0000 | 1028 E 63RD ST | Owned by City | - | PD 723 | 20 WOODLAWN | Unverified | |
| 20-14-317-032-0000 20-14-317-026-0000 | 1106 E 63RD ST 1126 E 63RD ST | Owned by City | - | PD 723 PD 723 | 20 WOODLAWN 20 WOODLAWN | Unverified | |
| 20-14-317-020-0000 | 6241 S GREENWOOD AVE | Owned by City Owned by City | - | RM-5 | 20 WOODLAWN | Unverified Unverified | |
| 20-22-204-001-0000 | 601 E 63RD ST | Owned by City | _ | B3-3 | 20 WOODLAWN | Unverified | _ |
| 20-15-420-030-0000 | 616 E 63RD ST | Owned by City | - | B3-3 | 20 WOODLAWN | Unverified | _ |
| 20-16-412-010-0000 | 6029 S LA SALLE ST | Owned by City | - | RS-3 | 20 ENGLEWOOD | Unverified | _ |
| 20-16-415-005-0000 | 6109 S STEWART AVE | Owned by City | - | RS-3 | 20 ENGLEWOOD | Unverified | |
| 20-15-116-002-0000 | 5709 S INDIANA AVE | Owned by City | - | RM-5 | 20 WASHINGTON PARK | Unverified | |
| 20-16-212-021-0000 | 5728 S LA SALLE ST | Owned by City | - | RS-3 | 20 ENGLEWOOD | Unverified | |
| 20-16-100-025-0000 | 5627 S HALSTED ST | Owned by City | - | C1-2 | 20 ENGLEWOOD | Unverified | |
| 20-16-100-070-0000 | 5652 S EMERALD AVE | Owned by City | - | RS-3 | 20 ENGLEWOOD | Unverified | |
| 20-16-101-063-0000 | 5630 S UNION AVE | Owned by City | - | RS-3 | 20 ENGLEWOOD | Unverified | |
| 20-16-121-038-0000 | 712 W 59TH ST | Owned by City | - | RS-3 M1-2 | 20 ENGLEWOOD | Unverified | |
| 20-16-123-001-0000 20-16-200-006-0000 | 5801 S LOWE AVE 5525 S STEWART AVE | Owned by City Owned by City | - | RS-3 | 20 ENGLEWOOD 20 ENGLEWOOD | Unverified Unverified | |
| 20-15-117-022-0000 | 5746 S CALUMET AVE | Owned by City | - | B3-3 | 20 WASHINGTON PARK | Unverified | |
| 20-16-415-020-0000 | 327 W 61ST ST | Owned by City | - | RS-3 | 20 ENGLEWOOD | | _ |
| 20-15-121-018-0000 | 5812 S INDIANA AVE | Owned by City | - | RM-5 | 20 WASHINGTON PARK | Unverified | |
| 20-15-123-020-0000 | 5850 S CALUMET AVE | Owned by City | - | RM-5 | 20 WASHINGTON PARK | Unverified | |
| 20-15-123-021-0000 | 5809 S PRAIRIE AVE | Owned by City | - | B3-3 | 20 WASHINGTON PARK | Unverified | |
| 20-16-112-009-0000 | 5731 S HALSTED ST | Owned by City | - | C1-2 | 20 ENGLEWOOD | Unverified | |
| 20-16-405-032-0000 | 37 W 59TH ST | Owned by City | - | C1-2 | 20 WASHINGTON PARK | Unverified | |
| 20-16-409-009-0000 | 335 W 60TH PL | Owned by City | - | RS-3 | 20 ENGLEWOOD | Unverified | 2/5/2002 |
| 20-16-414-024-0000 20-08-123-028-0000 | 6004 S STATE ST 1238 W 50TH ST | Owned by City Owned by City | - | C1-2 RS-3 | 20 WASHINGTON PARK 20 NEW CITY | Verified Unverified | 2/5/2002 - |
| 20-16-212-004-0000 | 5713 S WENTWORTH AVE | Owned by City | - | C1-1 | 20 ENGLEWOOD | Partially Verified | |
| 20-08-122-011-0000 | 4959 S LOOMIS BLVD | Owned by City | - | RT-4 | 20 NEW CITY | Unverified | _ |
| 20-08-429-008-0000 | 927 W 54TH PL | Owned by City | - | RS-3 | 20 NEW CITY | Unverified | |
| 20-15-111-022-0000 | 5656 S CALUMET AVE | Owned by City | - | RM-5 | 20 WASHINGTON PARK | Unverified | |
| 20-15-112-001-0000 | 5601 S CALUMET AVE | Owned by City | - | RM-5 | 20 WASHINGTON PARK | Unverified | |
| 20-08-104-044-0000 | 4758 S ADA ST | Owned by City | - | RS-3 | 20 NEW CITY | Unverified | |
| 20-08-309-027-0000 | 5212 S LAFLIN ST | Owned by City | - | RS-3 | 20 NEW CITY | Unverified | |
| 20-15-310-021-0000 20-15-101-006-0000 | 6020 S CALUMET AVE | Owned by City | - | RM-5 | 20 WASHINGTON PARK 20 WASHINGTON PARK | Unverified | |
| 20-08-421-059-0000 | 5551 S WABASH AVE 917 W 53RD PL | Owned by City Owned by City | - | RT-4 RS-3 | 20 NEW CITY | Unverified Unverified | |
| 20-08-214-014-0000 | 5037 S RACINE AVE | Owned by City | _ | RS-3 | 20 NEW CITY | Unverified | |
| 20-08-128-011-0000 | 5027 S LOOMIS BLVD | Owned by City | - | RS-3 | 20 NEW CITY | Unverified | |
| 20-08-128-013-0000 | 5033 S LOOMIS BLVD | Owned by City | - | RS-3 | 20 NEW CITY | Unverified | |
| 20-08-128-031-0000 | 5024 S ADA ST | Owned by City | - | RS-3 | 20 NEW CITY | Unverified | |
| 20-08-426-022-0000 | 5418 S MORGAN ST | Owned by City | - | RS-3 | 20 NEW CITY | Unverified | - |
| 20-08-426-024-0000 | 5422 S MORGAN ST | Owned by City | - | RS-3 | 20 NEW CITY | Unverified | |
| 20-08-219-027-0000 | 836 W 50TH PL | Owned by City | - | RS-3 | 20 NEW CITY | Onvermen | |
| 20-08-402-037-0000 20-08-402-045-0000 | 5138 S CARPENTER ST 5158 S CARPENTER ST | Owned by City | - | RS-3 RS-3 | 20 NEW CITY 20 NEW CITY | Unverified Unverified | - |
| 20-08-117-009-0000 | 4931 S JUSTINE ST | Owned by City Owned by City | - | RT-4 | 20 NEW CITY | Unverified | |
| 20-08-118-012-0000 | 1432 W 49TH PL | Owned by City | _ | RT-4 | 20 NEW CITY | Unverified | _ |
| 20-09-316-018-0000 | 5345 S HALSTED ST | Owned by City | - | C1-2 | 20 NEW CITY | Unverified | |
| 20-08-129-022-0000 | 5008 S THROOP ST | Owned by City | - | RS-3 | 20 NEW CITY | Unverified | |
| 20-08-129-024-0000 | 5012 S THROOP ST | Owned by City | - | RS-3 | 20 NEW CITY | Unverified | |
| 20-15-300-009-0000 | 5939 S STATE ST | Owned by City | - | B1-2 | 20 WASHINGTON PARK | Onvermen | - |
| 20-15-300-014-0000 | 5916 S WABASH AVE | Owned by City | - | RT-4 | 20 WASHINGTON PARK | Unverified | - |
| 20-15-301-010-0000 | 5908 S MICHIGAN AVE | Owned by City | - | RM-5 | 20 WASHINGTON PARK | Unverified | - |
| 20-08-129-032-0000 20-08-303-008-0000 | 5034 S THROOP ST 1409 W 51ST ST | Owned by City Owned by City | - | RS-3 B3-2 | 20 NEW CITY 20 NEW CITY | Unverified Unverified | |
| 20-08-305-033-0000 | 1409 W 5151 ST 5140 S THROOP ST | Owned by City Owned by City | _ | B3-2 RT-4 | 20 NEW CITY 20 NEW CITY | Unverified | |
| 20-08-129-039-0000 | 1320 W 51ST ST | Owned by City | - | B3-2 | 20 NEW CITY | Unverified | |
| 20-08-130-005-0000 | 5013 S THROOP ST | Owned by City | - | RS-3 | 20 NEW CITY | Unverified | - |
| 20-08-130-019-0000 | 5000 S ELIZABETH ST | Owned by City | - | RS-3 | 20 NEW CITY | Unverified | - |
| 20-09-324-035-0000 | 5404 S UNION AVE | Owned by City | - | RS-3 | 20 NEW CITY | Unverified | |
| 20-09-300-010-0000 | 5127 S HALSTED ST | Owned by City | - | C1-2 | 20 NEW CITY | Unverified | - |
| 20-09-300-018-0000 | 5149 S HALSTED ST | Owned by City | - | C1-2 | 20 NEW CITY | Unverified | - |
| 20-15-109-052-0000 | 5648 S INDIANA AVE | Owned by City | - | RM-5 | 20 WASHINGTON PARK | Unverified | - |
| 20-22-230-035-0000 | 702 E 67TH ST | Owned by City | - | RT-4 | 20 WOODLAWN | Unverified | - |
| 20-22-402-017-0000 20-23-213-047-0000 | 6749 S RHODES AVE 6506 S DORCHESTER AVE | Owned by City Owned by City | - | RS-3 RS-2 | 20 WOODLAWN 20 WOODLAWN | Unverified Unverified | - - |
| 20-23-213-047-0000 | 6342 S LANGLEY AVE | Owned by City | _ | RT-4 | 20 WOODLAWN | Unverified | |
| 20-22-203-032-0000 | | | | | | | |
| 20-22-203-032-0000 | 0342 3 DANGLET AVE | | | | | | |

| 20-23-110-013-0000 | 6439 S UNIVERSITY AVE | Owned by City | - | RT-4 | 20 WOODLAWN | Unverified | - |
|----------------------------------------------------------------------------------------------------------------------------------------------------------------------------------------------------------------------------------------------------------------------------------------------------------------------------------------------------------------------------------------------------------------------------------------------------------------------------------------------------------------------------------------------------------------------------------------------------------------------------------------------------------------------------------------------------------------------------------------------------------------------------------------------------------------------------------------------------------------------------------------------------------------------------------------------------------------------------------------------------------------------------------------------------------------------------------------------------------------------------------------------------------------------------------------------------------------------------------------------------------------------------------------------------------------------------------------------------------------------------------------------------------------------------------------------------------------|-------------------------------------------------------------------------------------------------------------------------------------------------------------------------------------------------------------------------------------------------------------------------------------------------------------------------------------------------------------------------------------------------------------------------------------------------------------------------------------------------------------------------------------------------------------------------------------------------------------------------------------------------------------------------------------------------------------------------------------------------------------------------------------------------------------------------------------------------------------------------------------------------------------------------------------------------------------------------------------------------------------------------------------------------------------------------------------------------------------------------------------------------------------------------------------------------------------------------------------------------------------------------------------------------------------------------------------------------------------------------------------------------------------------------------------------------------------------------------------------------------------------------------------------------------------------------------------------------------------------------------------------------------------------------------------------------------------------------------------------------------------------------------------------------------------------------------------------------------------------------------------------------------------------------------------------------------------------------------------------------------------------------------------------------------------------------------------------------------------------------------|-------------------------------------------------------------------------------------------------------------------------------------------------------------------------------------------------------------------------------------------------------------------------------------------------------------------------------------------------------------------------------------------------------------------------------------------------------------------------------------------------------------------------------------------------------------------------------------------------------------------------------------------------------------------------------------------------------------------------------------------------------------------------------------------------------------------------------------------------------------------------------------------------------------------------------------------------------------------------------------------------------------------------------------------------------------------------------------------------------------------------------------------------------------------------------------------------------------------------------------------------------------------------------------------------------------------------------------------------------------------------------------------------------------------------------------------------------------------------------------------------------------------------------------------------------------------------------------------------------------------------------------------------------------------------------------------------------------------------------------------------------------------------------------------------------------------------------------|-----------------------|------------------------------------------------------------------------------------------------------------------------------------------------------------------------------------------------------------------------------------------------------------------------------------------------------------------------------------------------------------------------------------------------------------------------------------------------------------------------------------------------------------------------------------------------------------------------------------------------------------------------------------------------------------------------------------------------------------------------------------------------------------------------------------------------------------------------------------------------------------------------------------------------------------------------------------------------------------------------------------------------------------------------------------------------------------------------------------------------------------------------------------------------------------------------------------------------------------------------------|--------------------------------------------------------------------------------------------------------------------------------------------------------------------------------------------------------------------------------------------------------------------------------------------------------------------------------------------------------------------------------------------------------------------------------------------------------------------------------------------------------------------------------------------------------------------------------------------------------------------------------------------------------------------------------------------------------------------------------------------------------------------------------------------------------------------------------------------------------------------------------------------------------------------------------------------------------------------------------------------------------------------------------------------------------------------------------------------------------------------------------------------------------------------------------------------------------------------------------------------------------------------------------------------------------------------------------------------------------------------------------------------------------------------------------------------------------------------------------------------------------------------------------------------------------------------------------------------------------------------------------------------------------------------------------------------------------------------------------------------------------------------------------------------------------------------------------------------------------------------------------------------------------------------------------------------------------------------------------------------------------------------------------------------------------------------------------------------------------------------------------|------------------------------------------------------------------------------------------------------------------------------------------------------------------------------------------------------------------------------------------------------------------------------------------------------------------------------------------------------------------------------------------------------------------------------------------------------------------------------------------------------------------------------------------------------------------------------------------------------------------------------------------------------------------------------------------------------------------------------------------------------------------------------------------------------------------------------------------------------------------------------------------------|------------------------|
| 20-21-204-034-0000 | 6216 S STEWART AVE | Owned by City | - | RS-3 | 20 ENGLEWOOD | Unverified | |
| 20-21-208-012-0000 | 6500 S HARVARD AVE | Owned by City | - | RT-4 | 20 ENGLEWOOD | Unverified | |
| 20-22-213-035-0000 20-15-117-027-0000 | 640 E 65TH ST 340 E 58TH ST | Owned by City | - | RT-4 B3-3 | 20 WOODLAWN 20 WASHINGTON PARK | Unverified Unverified | - |
| | | Owned by City | - | RS-3 | | | 4/20/2005 |
| 20-16-218-039-0000 20-14-309-002-0000 | 5766 S LA SALLE ST 6107 S INGLESIDE AVE | Owned by City Owned by City | - | RM-5 | 20 ENGLEWOOD 20 WOODLAWN | Verified Unverified | 4/20/2005 - |
| 20-14-318-019-0000 | 6212 S WOODLAWN AVE | Owned by City | _ | RM-5 | 20 WOODLAWN | Unverified | _ |
| 20-15-312-032-0000 | 6148 S STATE ST | Owned by City | | M1-2 | 20 GREATER GRAND CROSSING | Unverified | _ |
| 20-15-312-007-0000 | 6133 S STATE ST | Owned by City | - | M1-2 | 20 WASHINGTON PARK | Unverified | _ |
| 20-22-227-021-0000 | 536 E 67TH ST | Owned by City | - | RT-4 | 20 WOODLAWN | Verified | 6/12/2002 - |
| 20-16-300-076-0000 | 5920 S UNION AVE | Owned by City | - | RS-3 | 20 ENGLEWOOD | Unverified | |
| 20-16-302-035-0000 | 617 W 59TH ST | Owned by City | - | M1-2 | 20 ENGLEWOOD | Unverified | - |
| 20-21-116-012-0000 | 6523 S EMERALD AVE | Owned by City | - | RT-4 | 20 ENGLEWOOD | Unverified | - |
| 20-21-113-016-0000 | 6447 S NORMAL BLVD | Owned by City | - | RT-4 | 20 ENGLEWOOD | Unverified | - |
| 20-21-113-015-0000 | 6447 S NORMAL BLVD | Owned by City | - | RT-4 | 20 ENGLEWOOD | Unverified | - |
| 20-16-320-018-0000 | 426 W 62ND ST | Owned by City | - | RS-3 | 20 ENGLEWOOD | Unverified | |
| 20-16-313-023-0000 | 542 W 61ST ST | Owned by City | - | RS-3 | 20 ENGLEWOOD | Unverified | - |
| 20-16-220-035-0000 | 5760 S LAFAYETTE AVE | Owned by City | Υ | RS-3 RS-3 | 20 WASHINGTON PARK | Unverified | 3/5/2002 - |
| 20-08-420-008-0000 20-16-325-016-0000 | 835 W 53RD ST 501 W ENGLEWOOD AVE | Owned by City Owned by City | - | RS-3 | 20 NEW CITY 20 ENGLEWOOD | Verified Verified | 12/5/1999 - |
| 20-09-308-022-0000 | 5204 S EMERALD AVE | Owned by City | - | RS-3 | 20 NEW CITY | Verified | 2/20/1991 - |
| 20-23-115-030-0000 | 6532 S ELLIS AVE | Owned by City | _ | RT-4 | 20 WOODLAWN | Partially Verified | |
| 20-23-111-008-0000 | 6449 S MINERVA AVE | Owned by City | - | RT-4 | 20 WOODLAWN | Partially Verified | _ |
| 20-23-110-038-0000 | 6458 S UNIVERSITY AVE | Owned by City | - | RT-4 | 20 WOODLAWN | Partially Verified | - |
| 20-23-111-007-0000 | 6447 S MINERVA AVE | Owned by City | - | RT-4 | 20 WOODLAWN | Partially Verified | |
| 20-23-105-011-0000 | 6351 S INGLESIDE AVE | Owned by City | - | RT-4 | 20 WOODLAWN | Partially Verified | - |
| 20-23-100-009-0000 | 6326 S MARYLAND AVE | Owned by City | - | B3-3 | 20 WOODLAWN | Partially Verified | - |
| 20-14-316-008-0000 | 6241 S ELLIS AVE | Owned by City | - | RM-5 | 20 WOODLAWN | Partially Verified | - |
| 20-14-317-024-0000 | 6240 S UNIVERSITY AVE | Owned by City | - | PD 723 | 20 WOODLAWN | Partially Verified | - |
| 20-14-315-019-0000 | 6220 S ELLIS AVE | Owned by City | - | PD 1182 | 20 WOODLAWN | Partially Verified | |
| 20-14-316-019-0000 | 6218 S GREENWOOD AVE | Owned by City | - | RM-5 | 20 WOODLAWN | Partially Verified | |
| 20-22-220-026-0000 | 6518 S CHAMPLAIN AVE | Owned by City | - | RT-4 | 20 WOODLAWN | Verified | 6/21/1995 - |
| 20-16-100-056-0000 | 5618 S EMERALD AVE | Owned by City | - | RS-3 | 20 ENGLEWOOD | Unverified | |
| 20-22-405-023-0000 | 6708 S EVANS AVE | Owned by City | - | RS-3 | 20 WOODLAWN 20 WOODLAWN | Unverified | - |
| 20-22-220-008-0000 20-20-223-033-0000 | 6525 S ST LAWRENCE AVE 6555 S HALSTED ST | Owned by City Owned by City | - | RT-4 B3-2 | 20 WOODLAWN 20 ENGLEWOOD | Unverified Partially Verified | |
| 20-28-311-047-0000 | 5256 S LOOMIS BLVD | Owned by City | | B1-2 | 20 NEW CITY | Verified | 5/17/1996 - |
| 20-21-105-041-0000 | 410 W 64TH ST | Owned by City | _ | RT-4 | 20 ENGLEWOOD | Partially Verified | 3/17/1330 |
| 20-21-104-002-0000 | 603 W 63RD ST | Owned by City | _ | B3-3 | 20 ENGLEWOOD | Partially Verified | _ |
| 20-09-316-005-0000 | 5311 S HALSTED ST | Owned by City | - | C1-2 | 20 NEW CITY | Verified | 2/5/2002 - |
| 20-16-316-025-0000 | 524 W 61ST PL | Owned by City | - | RS-3 | 20 ENGLEWOOD | Partially Verified | - |
| 20-16-317-010-0000 | 427 W 61ST ST | Owned by City | - | RS-3 | 20 ENGLEWOOD | Partially Verified | |
| 20-16-317-028-0000 | 6100 S STEWART AVE | Owned by City | - | RS-3 | 20 ENGLEWOOD | Partially Verified | |
| 20-21-208-006-0000 | 6527 S STEWART AVE | Owned by City | - | RT-4 | 20 ENGLEWOOD | Verified | 11/17/1998 - |
| 20-08-125-005-0000 | 5009 S JUSTINE ST | Owned by City | - | RT-4 | 20 NEW CITY | Verified | 6/26/2002 - |
| 20-15-111-009-0000 | 5645 S PRAIRIE AVE | Owned by City | - | RM-5 | 20 WASHINGTON PARK | Verified | 8/7/2000 - |
| 20-21-204-029-0000 | 6206 S STEWART AVE | Owned by City | - | RS-3 | 20 ENGLEWOOD | Verified | 9/27/1994 - |
| 20-08-407-014-0000 | 821 W 51ST PL | Owned by City | - | RS-3 | 20 NEW CITY | Verified | 2/5/2002 - |
| | | | | | | | |
| 20-15-124-015-0000 | 5800 S DR MARTIN LUTHER KING JR DR | Owned by City | - | RM-5 | 20 WASHINGTON PARK | Verified | 1/12/1995 - |
| 20-08-221-013-0000 | 825 W 50TH PL | Owned by City | - | RS-3 | 20 NEW CITY | Verified | 2/25/2000 - |
| 20-08-221-013-0000 20-15-422-027-0000 | 825 W 50TH PL 700 E 63RD ST | Owned by City Owned by City | - - - | RS-3 B3-3 | 20 NEW CITY 20 WOODLAWN | Verified Verified | |
| 20-08-221-013-0000 20-15-422-027-0000 20-23-220-003-0000 | 825 W 50TH PL 700 E 63RD ST 1403 E 65TH PL | Owned by City Owned by City Owned by City | - | RS-3 B3-3 RM-5 | 20 NEW CITY 20 WOODLAWN 20 WOODLAWN | Verified Verified Unverified | 2/25/2000 - |
| 20-08-221-013-0000 20-15-422-027-0000 20-23-220-003-0000 20-23-212-016-0000 | 825 W 50TH PL 700 E 63RD ST 1403 E 65TH PL 6447 S KIMBARK AVE | Owned by City Owned by City Owned by City Owned by City | | RS-3 B3-3 RM-5 RS-2 | 20 NEW CITY 20 WOODLAWN 20 WOODLAWN 20 WOODLAWN | Verified Verified Unverified Unverified | 2/25/2000 - |
| 20-08-221-013-0000 20-15-422-027-0000 20-23-220-003-0000 20-23-212-016-0000 20-23-102-008-0000 | 825 W 50TH PL 700 E 63RD ST 1403 E 65TH PL 6447 S KIMBARK AVE 6441 S COTTAGE GROVE AVE | Owned by City Owned by City Owned by City Owned by City Owned by City | - | RS-3 B3-3 RM-5 RS-2 B3-2 | 20 NEW CITY 20 WOODLAWN 20 WOODLAWN 20 WOODLAWN 20 WOODLAWN | Verified Verified Unverified Unverified Unverified | 2/25/2000 - |
| 20-08-221-013-0000 20-15-422-027-0000 20-23-220-003-0000 20-23-212-016-0000 20-23-102-008-0000 20-23-106-043-0000 | 825 W SOTH PL 700 E 63RD ST 1403 E 65TH PL 6447 S KIMBARK AVE 6441 S COTTAGE GROVE AVE 6328 S GREENWOOD AVE | Owned by City Owned by City Owned by City Owned by City Owned by City Owned by City | - - - | RS-3 B3-3 RM-5 RS-2 B3-2 RT-4 | 20 NEW CITY 20 WOODLAWN 20 WOODLAWN 20 WOODLAWN 20 WOODLAWN 20 WOODLAWN | Verified Verified Unverified Unverified Unverified Unverified | 2/25/2000 - |
| 20-08-221-013-0000 20-15-422-027-0000 20-23-220-003-0000 20-23-212-016-0000 20-23-102-008-0000 | 825 W 50TH PL 700 E 63RD ST 1403 E 65TH PL 6447 S KIMBARK AVE 6441 S COTTAGE GROVE AVE | Owned by City Owned by City Owned by City Owned by City Owned by City Owned by City Owned by City | - - - | RS-3 B3-3 RM-5 RS-2 B3-2 | 20 NEW CITY 20 WOODLAWN 20 WOODLAWN 20 WOODLAWN 20 WOODLAWN | Verified Verified Unverified Unverified Unverified | 2/25/2000 - |
| 20-08-221-013-0000 20-15-422-027-0000 20-23-220-003-0000 20-23-212-016-0000 20-23-102-008-0000 20-23-106-043-0000 20-23-106-043-0000 | 825 W SOTH PL 700 E 63RD ST 1403 E 65TH PL 6447 S KIMBARK AVE 6441 S COTTAGE GROVE AVE 6328 S GREENWOOD AVE 6328 S WOODLAWN AVE | Owned by City Owned by City Owned by City Owned by City Owned by City Owned by City | - - - | RS-3 B3-3 RM-5 RS-2 B3-2 RT-4 PD 723 | 20 NEW CITY 20 WOODLAWN | Verified Verified Unverified Unverified Unverified Unverified Unverified | 2/25/2000 - |
| 20-08-221-013-0000 20-15-422-027-0000 20-23-220-003-0000 20-23-120-016-0000 20-23-102-008-0000 20-23-106-043-0000 20-23-108-014-0000 20-23-108-014-0000 | 825 W SOTH PL 700 E 63RD ST 1403 E 65TH PL 6447 S KIMBARK AVE 6441 S COTTAGE GROVE AVE 6328 S GREENWOOD AVE 6328 S WOODLAWN AVE 6315 S DREXEL AVE | Owned by City | - - - - | RS-3 B3-3 RM-5 RS-2 B3-2 RT-4 PD 723 B1-3 | 20 NEW CITY 20 WOODLAWN | Verified Verified Unverified | 2/25/2000 - |
| 20-08-221-013-0000 20-15-422-027-0000 20-23-220-003-0000 20-23-212-016-0000 20-23-102-008-0000 20-23-106-043-0000 20-23-108-014-0000 20-23-104-003-0000 20-23-101-039-0000 | 825 W 50TH PL 700 E 63RD ST 1403 E 65TH PL 6447 S KIMBARK AVE 6441 S COTTAGE GROVE AVE 6328 S GREENWOOD AVE 6328 S WOODLAWN AVE 6315 S DREXEL AVE 835 E 63RD ST | Owned by City Owned by City | - - - - - | RS-3 B3-3 RM-5 RS-2 B3-2 RT-4 PD 723 B1-3 B3-3 | 20 NEW CITY 20 WOODLAWN | Verified Verified Unverified | 2/25/2000 - |
| 20-08-221-013-0000 20-15-422-027-0000 20-23-220-003-0000 20-23-212-016-0000 20-23-102-008-0000 20-23-108-014-0000 20-23-104-003-0000 20-23-104-003-0000 20-23-106-038-0000 20-23-107-009-0000 20-14-318-015-0000 20-14-317-009-0000 | 825 W 50TH PL 700 E 63RD ST 1403 E 65TH PL 6447 S KIMBARK AVE 6441 S COTTAGE GROVE AVE 6328 S GREENWOOD AVE 6328 S GREENWO AVE 6328 S WOODLAWN AVE 6315 S DREXEL AVE 835 E 63RD ST 6300 S GREENWOOD AVE 1154 E 63RD ST 6239 S GREENWOOD AVE | Owned by City | - - - - - | RS-3 B3-3 RM-5 RS-2 B3-2 RT-4 PD 723 B1-3 B3-3 PD 723 PD 723 RM-5 | 20 NEW CITY 20 WOODLAWN | Verified Verified Unverified | 2/25/2000 - |
| 20-08-221-013-0000 20-15-422-027-0000 20-23-20-003-0000 20-23-212-016-0000 20-23-102-008-0000 20-23-106-043-0000 20-23-108-014-0000 20-23-104-003-0000 20-23-104-003-0000 20-23-106-038-0000 20-14-318-015-0000 20-14-318-015-0000 20-14-412-009-0000 | 825 W SOTH PL 700 E 63RD ST 1403 E 65TH PL 6447 S KIMBARK AVE 6441 S COTTAGE GROVE AVE 6328 S GREENWOOD AVE 6328 S WOODLAWN AVE 6315 S DREXEL AVE 835 E 63RD ST 6300 S GREENWOOD AVE 1154 E 63RD ST 6239 S GREENWOOD AVE | Owned by City | - - - - - | RS-3 B3-3 RM-5 RS-2 B3-2 RT-4 PD 723 B1-3 B3-3 PD 723 PD 723 RM-5 RM-5 | 20 NEW CITY 20 WOODLAWN | Verified Verified Unverified | 2/25/2000 - |
| 20-08-221-013-0000 20-15-422-027-0000 20-23-210-003-0000 20-23-102-008-0000 20-23-106-043-0000 20-23-106-043-0000 20-23-104-003-0000 20-23-104-003-0000 20-23-104-039-0000 20-14-318-015-0000 20-14-317-009-0000 20-14-317-009-0000 20-14-414-037-0000 | 825 W SOTH PL 700 E 63RD ST 1403 E 65TH PL 6447 S KIMBARK AVE 6441 S COTTAGE GROVE AVE 6328 S GREENWOOD AVE 6328 S WOODLAWN AVE 6315 S DREXEL AVE 835 E 63RD ST 6300 S GREENWOOD AVE 1154 E 63RD ST 6239 S GREENWOOD AVE 6236 S KIMBARK AVE 6066 S STATE ST | Owned by City | - - - - - | RS-3 B3-3 RM-5 RS-2 B3-2 RT-4 PD 723 B1-3 B3-3 PD 723 PD 723 RM-5 RM-5 C1-2 | 20 NEW CITY 20 WOODLAWN 20 WASHINGTON PARK | Verified Verified Verified Unverified | 2/25/2000 - |
| 20-08-221-013-0000 20-15-422-027-0000 20-23-220-003-0000 20-23-212-016-0000 20-23-102-008-0000 20-23-108-014-0000 20-23-104-003-0000 20-23-104-003-0000 20-23-106-038-0000 20-14-318-015-0000 20-14-317-009-0000 20-14-412-020-0000 20-16-414-037-0000 20-16-414-004-0000 | 825 W 50TH PL 700 E 63RD ST 1403 E 65TH PL 6447 S KIMBARK AVE 6441 S COTTAGE GROVE AVE 6328 S GREENWOOD AVE 6328 S GREENWOOD AVE 6315 S DREXEL AVE 833 E 63RD ST 6300 S GREENWOOD AVE 1154 E 63RD ST 6239 S GREENWOOD AVE 6236 S KIMBARK AVE 6066 S STATE ST 6107 S STEWART AVE | Owned by City | - - - - - | RS-3 B3-3 RM-5 RS-2 B3-2 RT-4 PD 723 B1-3 B3-3 PD 723 PD 723 PD 723 RM-5 RM-5 C1-2 RS-3 | 20 NEW CITY 20 WOODLAWN | Verified Verified Unverified | 2/25/2000 - |
| 20-08-221-013-0000 20-15-422-027-0000 20-23-20-003-0000 20-23-102-008-0000 20-23-102-008-0000 20-23-106-043-0000 20-23-108-014-0000 20-23-104-003-0000 20-23-104-003-0000 20-14-318-015-0000 20-14-318-015-0000 20-14-412-020-0000 20-16-414-037-00000 20-16-415-004-0000 20-15-116-001-0000 | 825 W SOTH PL 700 E 63RD ST 1403 E 65TH PL 6447 S KIMBARK AVE 6441 S COTTAGE GROVE AVE 6328 S GREENWOOD AVE 6328 S GREENWOOD AVE 6315 S DREXEL AVE 835 E 63RD ST 6300 S GREENWOOD AVE 1154 E 63RD ST 6239 S GREENWOOD AVE 6236 S KIMBARK AVE 6066 S STATE ST 6107 S STEWART AVE 5701 S INDIANA AVE | Owned by City | - - - - - | RS-3 B3-3 RM-5 RS-2 B3-2 RT-4 PD 723 B1-3 B3-3 PD 723 PD 723 RM-5 RM-5 C1-2 RS-3 RM-5 | 20 NEW CITY 20 WOODLAWN 20 WASHINGTON PARK 20 ENGLEWOOD 20 WASHINGTON PARK | Verified Verified Unverified | 2/25/2000 - |
| 20-08-221-013-0000 20-15-422-027-0000 20-23-210-003-0000 20-23-212-016-0000 20-23-102-008-0000 20-23-106-043-0000 20-23-106-043-0000 20-23-104-003-0000 20-23-104-003-0000 20-14-318-015-0000 20-14-317-009-0000 20-14-412-020-0000 20-16-415-004-0000 20-16-415-004-0000 20-16-100-059-0000 | 825 W SOTH PL 700 E 63RD ST 1403 E 65TH PL 6447 S KIMBARK AVE 6441 S COTTAGE GROVE AVE 6328 S GREENWOOD AVE 6328 S WOODLAWN AVE 6315 S DREXEL AVE 835 E 63RD ST 6300 S GREENWOOD AVE 1154 E 63RD ST 6239 S GREENWOOD AVE 6236 S KIMBARK AVE 6066 S STATE ST 6107 S STEWART AVE 5701 S INDIANA AVE 5624 S EMERALD AVE | Owned by City | | RS-3 B3-3 RM-5 RS-2 B3-2 RT-4 PD 723 B3-3 PD 723 RM-5 C1-2 RS-3 RM-5 RM-5 RM-5 RM-5 RM-5 RM-5 | 20 NEW CITY 20 WOODLAWN 20 WASHINGTON PARK 20 ENGLEWOOD | Verified Verified Verified Unverified | 2/25/2000 - |
| 20-08-221-013-0000 20-15-422-027-0000 20-23-212-016-0000 20-23-212-016-0000 20-23-102-008-0000 20-23-108-010-0000 20-23-104-003-0000 20-23-104-003-0000 20-23-106-038-0000 20-14-318-015-0000 20-14-317-009-0000 20-14-412-020-0000 20-16-415-004-0000 20-16-116-001-0000 20-16-116-001-0000 20-16-116-001-00000 20-16-110-059-00000 20-16-120-009-00000 | 825 W 50TH PL 700 E 63RD ST 1403 E 65TH PL 6447 S KIMBARK AVE 6441 S COTTAGE GROVE AVE 6328 S GREENWOOD AVE 6328 S GREENWOOD AVE 6315 S DREXEL AVE 833 E 63RD ST 6300 S GREENWOOD AVE 1154 E 63RD ST 6239 S GREENWOOD AVE 6236 S KIMBARK AVE 6066 S STATE ST 6107 S STEWART AVE 5701 S INDIANA AVE 5624 S EMBRALD AVE 5845 S HALSTED ST | Owned by City | - - - - - | RS-3 B3-3 RM-5 RS-2 B3-2 RT-4 PD 723 B1-3 B3-3 PD 723 PD 723 RM-5 RM-5 C1-2 RS-3 RM-5 RM-5 RM-5 RM-5 | 20 NEW CITY 20 WOODLAWN 20 ENGLEWOOD | Verified Verified Verified Unverified | 2/25/2000 - |
| 20-08-221-013-0000 20-15-422-027-0000 20-13-422-003-0000 20-23-212-016-0000 20-23-102-008-0000 20-23-102-008-0000 20-23-108-014-0000 20-23-104-003-0000 20-23-104-003-0000 20-14-318-015-0000 20-14-318-015-0000 20-14-412-020-0000 20-16-414-037-00000 20-16-415-004-0000 20-16-100-059-00000 20-16-100-059-00000 20-16-100-009-00000 20-16-110-009-00000 20-15-312-025-00000 | 825 W SOTH PL 700 E 63RD ST 1403 E 65TH PL 6447 S KIMBARK AVE 6441 S COTTAGE GROVE AVE 6328 S GREENWOOD AVE 6328 S GREENWOOD AVE 6315 S DREXEL AVE 835 E 63RD ST 6300 S GREENWOOD AVE 1154 E 63RD ST 6239 S GREENWOOD AVE 6236 S KIMBARK AVE 6066 S STATE ST 6107 S STEWART AVE 5701 S INDIANA AVE 5624 S EMERALD AVE 5845 S HALSTED ST 6255 S STATE ST | Owned by City | | RS-3 B3-3 RM-5 RS-2 B3-2 RT-4 PD 723 B3-3 PD 723 RM-5 C1-2 RS-3 RM-5 RM-5 RM-5 RM-5 RM-5 RM-5 | 20 NEW CITY 20 WOODLAWN 20 WASHINGTON PARK 20 ENGLEWOOD | Verified Verified Verified Unverified | 2/25/2000 - |
| 20-08-221-013-0000 20-15-422-027-0000 20-23-212-016-0000 20-23-212-016-0000 20-23-102-008-0000 20-23-108-010-0000 20-23-104-003-0000 20-23-104-003-0000 20-23-106-038-0000 20-14-318-015-0000 20-14-317-009-0000 20-14-412-020-0000 20-16-415-004-0000 20-16-116-001-0000 20-16-116-001-0000 20-16-116-001-00000 20-16-110-059-00000 20-16-120-009-00000 | 825 W 50TH PL 700 E 63RD ST 1403 E 65TH PL 6447 S KIMBARK AVE 6441 S COTTAGE GROVE AVE 6328 S GREENWOOD AVE 6328 S GREENWOOD AVE 6315 S DREXEL AVE 833 E 63RD ST 6300 S GREENWOOD AVE 1154 E 63RD ST 6239 S GREENWOOD AVE 6236 S KIMBARK AVE 6066 S STATE ST 6107 S STEWART AVE 5701 S INDIANA AVE 5624 S EMBRALD AVE 5845 S HALSTED ST | Owned by City | | RS-3 B3-3 RM-5 RM-5 RS-2 B3-2 RT-4 PD 723 B1-3 B3-3 PD 723 RM-5 RM-5 C1-2 RM-5 RM-5 RM-5 RM-5 RS-3 RM-5 RS-3 RM-5 RS-3 RM-5 RS-3 RM-5 RS-3 RM-5 RS-3 RM-5 RS-3 RM-5 RS-3 RM-5 RS-3 RM-5 RS-3 RM-5 RS-3 RM-5 RS-3 RM-5 RS-3 RM-5 RM-5 RM-5 RM-5 RM-5 RM-5 RM-5 RM-5 | 20 NEW CITY 20 WOODLAWN 20 WASHINGTON PARK 20 ENGLEWOOD 20 WASHINGTON PARK 20 ENGLEWOOD 20 ENGLEWOOD 20 ENGLEWOOD | Verified Verified Verified Unverified | 2/25/2000 - |
| 20-08-221-013-0000 20-15-422-027-0000 20-23-20-003-0000 20-23-212-016-0000 20-23-102-008-0000 20-23-106-043-0000 20-23-106-043-0000 20-23-108-014-0000 20-23-104-003-0000 20-14-318-015-0000 20-14-317-009-0000 20-16-414-037-0000 20-16-415-004-0000 20-16-116-001-0000 20-16-110-0059-0000 20-16-120-009-0000 20-16-120-009-0000 20-16-120-009-0000 20-16-120-009-0000 20-16-120-009-0000 20-16-120-000000 20-16-120-000000000000000000000000000000 | 825 W 50TH PL 700 E 63RD ST 1403 E 65TH PL 6447 S KIMBARK AVE 6441 S COTTAGE GROVE AVE 6328 S GREENWOOD AVE 6328 S GREENWOOD AVE 6328 S WOODLAWN AVE 6315 S DREXEL AVE 835 E 63RD ST 6300 S GREENWOOD AVE 1154 E 63RD ST 6239 S GREENWOOD AVE 154 E 63RD ST 6239 S GREENWOOD AVE 6236 S KIMBARK AVE 6066 S STATE ST 6107 S STEWART AVE 5701 S INDIANA AVE 5624 S EMERALD AVE 5845 S HALSTED ST 6255 S STATE ST 325 W 615T ST | Owned by City | | RS-3 B3-3 RM-5 RS-2 B3-2 RT-4 PD 723 B1-3 B3-3 PD 723 PD 723 RM-5 C1-2 RS-3 M1-2 C1-2 RS-3 M1-2 C1-2 RS-3 | 20 NEW CITY 20 WOODLAWN 20 WASHINGTON PARK 20 ENGLEWOOD 20 ENGLEWOOD 20 ENGLEWOOD 20 WASHINGTON PARK 20 ENGLEWOOD 20 WASHINGTON PARK 20 ENGLEWOOD 20 WASHINGTON PARK 20 ENGLEWOOD | Verified Verified Verified Unverified | 2/25/2000 - |
| 20-08-221-013-0000 20-15-422-027-0000 20-23-212-016-0000 20-23-212-016-0000 20-23-102-008-0000 20-23-108-010-0000 20-23-108-010-0000 20-23-108-010-0000 20-23-108-010-0000 20-23-101-039-0000 20-13-10-039-0000 20-14-317-009-0000 20-14-412-020-0000 20-16-418-004-0000 20-15-116-001-0000 20-16-120-009-0000 20-16-120-009-0000 20-16-120-009-0000 20-16-131-0025-0000 20-16-418-004-0000 20-16-120-009-0000 20-16-120-009-0000 20-16-120-009-0000 20-16-120-009-0000 20-16-120-009-0000 20-15-120-010-0000 20-15-120-010-0000 20-15-120-010-0000 20-15-120-010-0000 20-15-120-010-0000 20-15-120-010-0000 20-15-120-010-0000 20-15-120-010-0000 | 825 W 50TH PL 700 E 63RD ST 1403 E 65TH PL 6447 S KIMBARK AVE 6441 S COTTAGE GROVE AVE 6328 S GREENWOOD AVE 6328 S GREENWOOD AVE 6328 S GREENWOOD AVE 1532 S DREXEL AVE 835 E 63RD ST 6300 S GREENWOOD AVE 154 E 63RD ST 6239 S GREENWOOD AVE 16236 S KIMBARK AVE 6066 S STATE ST 6107 S STEWART AVE 5701 S INDIANA AVE 5845 S HALSTED ST 6255 S STATE ST 525 W 61ST ST 6145 S PRINCETON AVE 5801 S INDIANA AVE | Owned by City | | RS-3 B3-3 RM-5 RS-2 B3-2 RT-4 PD 723 B1-3 B3-3 PD 723 PD 723 RM-5 RM-5 RM-5 RM-5 C1-2 RS-3 RM-5 RM-5 RM-5 RM-5 RM-5 RM-5 RM-5 RM-5 | 20 NEW CITY 20 WOODLAWN 20 WASHINGTON PARK 20 ENGLEWOOD 20 WASHINGTON PARK 20 ENGLEWOOD 20 WASHINGTON PARK 20 WOODLAWN | Verified Verified Verified Unverified | 2/25/2000 - |
| 20-08-221-013-0000 20-15-422-027-0000 20-23-220-003-0000 20-23-212-016-0000 20-23-102-008-0000 20-23-106-043-0000 20-23-104-003-0000 20-23-104-003-0000 20-23-104-003-0000 20-13-104-003-0000 20-14-318-015-0000 20-14-317-009-0000 20-16-415-004-0000 20-15-116-001-0000 20-15-116-001-0000 20-15-312-025-0000 20-16-415-021-0000 20-16-415-021-0000 20-16-115-011-0000 20-15-312-025-0000 20-16-415-021-0000 20-16-415-021-0000 20-16-415-031-0000 20-16-415-031-0000 20-15-122-033-0000 20-15-122-033-0000 20-15-403-0317-0000 | 825 W 50TH PL 700 E 63RD ST 1403 E 65TH PL 6447 S KIMBARK AVE 6441 S COTTAGE GROVE AVE 6328 S GREENWOOD AVE 6328 S GREENWOOD AVE 6328 S GREENWOOD AVE 6315 S DREXEL AVE 833 E 63RD ST 6300 S GREENWOOD AVE 1154 E 63RD ST 6300 S GREENWOOD AVE 6236 S KIMBARK AVE 6066 S STATE ST 6107 S STEWART AVE 5701 S INDIANA AVE 5804 S EMERALD AVE 5845 S HALSTED ST 6255 S STATE ST 325 W 61ST ST 6145 S PRINCETON AVE 5801 S INDIANA AVE 6041 S EBERHART AVE 6041 S EBERHART AVE | Owned by City | | RS-3 B3-3 RM-5 RS-2 B3-2 RT-4 PD 723 B1-3 B3-3 PD 723 PD 723 RM-5 C1-2 RS-3 RM-5 C1-2 C1-2 RS-3 RS-3 RS-3 RS-3 RS-3 RS-3 RS-3 RS-3 | 20 NEW CITY 20 WOODLAWN 20 WASHINGTON PARK 20 ENGLEWOOD 20 WASHINGTON PARK 20 OODLAWN 20 WOODLAWN | Verified Verified Verified Unverified | 2/25/2000 - |
| 20-08-221-013-0000 20-15-402-0000 20-13-422-007-0000 20-23-212-016-0000 20-23-102-008-0000 20-23-106-043-0000 20-23-108-014-0000 20-23-108-013-0000 20-23-104-003-0000 20-23-104-003-0000 20-14-318-015-0000 20-14-318-015-0000 20-14-412-020-0000 20-16-414-037-0000 20-16-415-004-0000 20-16-100-059-0000 20-16-415-004-0000 20-16-415-021-0000 20-16-415-021-0000 20-16-415-021-0000 20-16-415-021-0000 20-16-415-021-0000 20-16-415-021-0000 20-16-415-021-00000 20-15-403-017-00000 20-15-403-017-00000 20-15-403-017-00000 20-15-403-017-00000 20-15-403-017-00000 20-15-403-017-00000 20-15-403-017-00000 20-15-406-007-00000 | 825 W SOTH PL 700 E 63RD ST 1403 E 65TH PL 6447 S KIMBARK AVE 6441 S COTTAGE GROVE AVE 6328 S GREENWOOD AVE 6328 S GREENWOOD AVE 6328 S GREENWOOD AVE 6315 S DREXEL AVE 835 E 63RD ST 6300 S GREENWOOD AVE 1154 E 63RD ST 6239 S GREENWOOD AVE 6236 S KIMBARK AVE 6066 S STATE ST 6107 S STEWART AVE 5701 S INDIANA AVE 5701 S INDIANA AVE 5624 S EMERALD AVE 5845 S HALSTED ST 6255 S STATE ST 325 W 61ST ST 6145 S PRINCETON AVE 5801 S INDIANA AVE 6041 S EBERHART AVE 6048 S ST LAWRENCE AVE 6048 S ST LAWRENCE AVE | Owned by City | | RS-3 B3-3 RM-5 RS-2 B3-2 RT-4 PD 723 B1-3 B3-3 PD 723 PD 723 RM-5 C1-2 RS-3 RM-5 RS-3 RM-5 RS-3 RM-5 RS-3 RM-5 RS-3 RM-5 RS-3 RM-5 RS-3 RM-5 RS-3 RM-5 RS-3 RM-5 RS-3 RM-5 RS-3 RM-5 RS-3 RM-5 RS-3 RM-5 RS-3 RM-5 RS-3 RM-5 | 20 NEW CITY 20 WOODLAWN 20 WASHINGTON PARK 20 ENGLEWOOD 20 WASHINGTON PARK 20 ENGLEWOOD 20 ENGLEWOOD 20 ENGLEWOOD 20 WASHINGTON PARK 20 WOODLAWN 20 WOODLAWN 20 WOODLAWN | Verified Verified Verified Unverified | 2/25/2000 - |
| 20-08-221-013-0000 20-15-422-027-0000 20-23-212-016-0000 20-23-212-016-0000 20-23-102-008-0000 20-23-108-010-0000 20-23-108-010-0000 20-23-108-010-0000 20-23-104-003-0000 20-23-106-038-0000 20-13-10-039-0000 20-14-317-009-0000 20-14-412-020-0000 20-16-415-004-0000 20-15-116-001-0000 20-15-312-025-0000 20-16-418-004-0000 20-15-312-025-0000 20-16-418-004-0000 20-15-312-025-0000 20-16-418-004-0000 20-15-12-033-0000 20-15-404-032-0000 20-15-404-032-0000 20-15-406-007-00000 20-15-406-007-00000 20-15-406-007-00000 | 825 W 50TH PL 700 E 63RD ST 1403 E 65TH PL 6447 S KIMBARK AVE 6441 S COTTAGE GROVE AVE 6328 S GREENWOOD AVE 6328 S GREENWOOD AVE 6328 S GREENWOOD AVE 6315 S DREXEL AVE 835 E 63RD ST 6300 S GREENWOOD AVE 1154 E 63RD ST 6239 S GREENWOOD AVE 1639 S GREENWOOD AVE 1639 S GREENWOOD AVE 6236 S KIMBARK AVE 6066 S STATE ST 6107 S STEWART AVE 5701 S INDIANA AVE 5845 S HALSTED ST 6255 S STATE ST 325 W 61ST ST 6145 S PRINCETON AVE 5801 S INDIANA AVE 6041 S EBERHART AVE 6048 S ST LAWRENCE AVE 6048 S ST LAWRENCE AVE 6048 S ST CHAMPLAIN AVE 6048 S ST CHAMPLAIN AVE 6048 S ST CHAMPLAIN AVE 6045 S CHAMPLAIN AVE | Owned by City | | RS-3 B3-3 RM-5 RS-2 B3-2 RT-4 PD 723 B1-3 B3-3 PD 723 PD 723 RM-5 C1-2 RS-3 RM-5 C1-2 RS-3 RM-5 RM-5 RM-5 B3-3 RM-5 RM-5 RM-5 RM-5 RM-5 RM-5 RM-5 RM-5 | 20 NEW CITY 20 WOODLAWN 20 WASHINGTON PARK 20 ENGLEWOOD 20 ENGLEWOOD 20 ENGLEWOOD 20 ENGLEWOOD 20 ENGLEWOOD 20 ENGLEWOOD 20 WASHINGTON PARK 20 ENGLEWOOD 20 WASHINGTON PARK 20 ENGLEWOOD 20 WASHINGTON PARK 20 WOODLAWN | Verified Verified Verified Unverified | 2/25/2000 - |
| 20-08-221-013-0000 20-15-422-027-0000 20-13-422-007-0000 20-23-212-016-0000 20-23-102-008-0000 20-23-106-043-0000 20-23-108-010-0000 20-23-108-010-0000 20-23-108-038-0000 20-13-108-038-0000 20-14-318-015-0000 20-14-318-015-0000 20-16-415-001-0000 20-16-115-001-0000 20-16-115-001-0000 20-15-312-005-0000 20-16-418-001-0000 20-15-312-025-0000 20-16-418-001-0000 20-15-122-033-0000 20-15-408-001-0000 20-15-408-001-0000 20-15-408-001-0000 20-15-408-001-0000 20-15-408-001-0000 20-15-408-001-0000 20-15-408-001-0000 20-15-408-001-0000 20-15-408-001-0000 20-15-408-001-0000 20-15-408-001-0000 20-15-410-118-0000 20-15-411-018-0000 20-15-410-108-0000 | 825 W 50TH PL 700 E 63RD ST 1403 E 65TH PL 6447 S KIMBARK AVE 6441 S COTTAGE GROVE AVE 6328 S GREENWOOD AVE 6328 S GREENWOOD AVE 6328 S GREENWOOD AVE 6315 S DREXEL AVE 833 E 63RD ST 6300 S GREENWOOD AVE 1154 E 63RD ST 6300 S GREENWOOD AVE 6236 S KIMBARK AVE 6066 S STATE ST 6107 S STEWART AVE 5701 S INDIANA AVE 5624 S EMERALD AVE 5845 S HALSTED ST 6255 S STATE ST 325 W 61ST ST 6155 S FRINCETON AVE 5801 S INDIANA AVE 6041 S EBERHART AVE 6041 S EBERHART AVE 6041 S TAWRENCE AVE 6041 S TAWRENCE AVE 6041 S CHAMPLAIN AVE | Owned by City | | RS-3 B3-3 RM-5 RS-2 B3-2 RT-4 PD 723 B1-3 B3-3 PD 723 PD 723 RM-5 C1-2 RS-3 RM-5 RS-3 RM-5 RS-3 RS-3 RS-3 RS-3 RM-5 RS-3 RM-5 RS-3 RS-3 RM-5 RS-3 RS-3 RM-5 RS-3 RS-3 RM-5 RS-3 RS-3 RM-5 RS-3 RS-3 RS-3 RS-3 RS-3 RS-3 RS-3 RS-3 | 20 NEW CITY 20 WOODLAWN 20 WASHINGTON PARK 20 ENGLEWOOD 20 WASHINGTON PARK 20 WOODLAWN | Verified Verified Verified Unverified | 2/25/2000 - |
| 20-08-221-013-0000 20-15-402-0000 20-13-422-007-0000 20-23-212-016-0000 20-23-102-008-0000 20-23-102-008-0000 20-23-106-043-0000 20-23-108-014-0000 20-23-104-003-0000 20-23-104-003-0000 20-14-318-015-0000 20-14-318-015-0000 20-14-412-020-0000 20-16-414-037-0000 20-16-415-004-0000 20-15-116-001-0000 20-16-415-004-0000 20-15-312-025-0000 20-16-415-021-00000 20-15-312-025-0000 20-16-415-021-00000 20-15-403-017-00000 20-15-403-017-00000 20-15-403-017-00000 20-15-406-007-00000 20-15-406-007-00000 20-15-406-007-00000 20-15-406-007-00000 20-15-406-007-00000 20-15-406-0000000000000000000000000000000000 | 825 W SOTH PL 700 E 63RD ST 1403 E 65TH PL 6447 S KIMBARK AVE 6441 S COTTAGE GROVE AVE 6328 S GREENWOOD AVE 6328 S GREENWOOD AVE 6328 S GREENWOOD AVE 6315 S DREXEL AVE 835 E 63RD ST 6300 S GREENWOOD AVE 1154 E 63RD ST 6239 S GREENWOOD AVE 6236 S KIMBARK AVE 6066 S STATE ST 6107 S STEWART AVE 5701 S INDIANA AVE 5624 S EMERALD AVE 5845 S HAJSTE D ST 6255 S STATE ST 325 W 61ST ST 6255 S STATE ST 6256 S FRINCETON AVE 5801 S INDIANA AVE 6041 S EBERHART AVE 6045 S CHAMPLAIN AVE 6059 S RHODES AVE 5930 S LEATAVETTE AVE 349 W 60TH PL | Owned by City | | RS-3 B3-3 RM-5 RS-2 B3-2 RT-4 PD 723 B1-3 B3-3 PD 723 PD 723 RM-5 C1-2 RS-3 RM-5 RS-3 RM-5 RS-3 RM-5 RS-3 RM-5 RS-3 RM-5 RS-3 RM-5 RS-3 RM-5 RS-3 RM-5 RS-3 RM-5 RS-3 RM-5 RS-3 RM-5 RS-3 RM-5 RS-3 RM-5 RS-3 RM-5 RS-3 RM-5 RS-3 RM-5 RS-3 RM-5 RS-3 RM-5 RS-3 RM-5 RS-3 RM-5 RS-3 RM-5 RS-3 RM-5 RS-3 RM-5 RS-3 RM-5 RS-3 RM-5 RS-3 RM-5 RS-3 RM-5 RS-3 RM-5 RS-3 RM-5 RS-3 RM-5 RS-3 RM-5 RS-3 RM-5 RS-3 RM-5 RS-3 RM-5 RS-3 RM-5 RS-3 RM-5 RS-3 RM-5 RS-3 RM-5 RS-3 RM-5 RS-3 RM-5 RS-3 RM-5 RS-3 RM-5 RS-3 RM-5 RS-3 RM-5 RS-3 RM-5 RS-3 RM-5 RS-3 RM-5 RS-3 RM-5 RS-3 RM-5 RS-3 RM-5 RS-3 RS-3 RM-5 RS-3 RS-3 RM-5 RS-3 RS-3 RM-5 RS-3 RS-3 RS-3 RS-3 RS-3 RS-3 RS-3 RS-3 | 20 NEW CITY 20 WOODLAWN 20 WASHINGTON PARK 20 ENGLEWOOD 20 WASHINGTON PARK 20 WOODLAWN 20 WASHINGTON PARK 20 ENGLEWOOD | Verified Verified Verified Unverified | 2/25/2000 - |
| 20-08-221-013-0000 20-15-422-027-0000 20-23-212-016-0000 20-23-212-016-0000 20-23-102-008-0000 20-23-108-010-0000 20-23-108-010-0000 20-23-108-010-0000 20-23-104-039-0000 20-23-101-039-0000 20-13-101-039-0000 20-14-117-009-0000 20-14-117-009-0000 20-16-415-004-0000 20-15-116-001-0000 20-15-116-001-0000 20-15-312-025-0000 20-16-312-025-0000 20-16-418-004-0000 20-15-312-033-0000 20-15-404-032-0000 20-15-404-032-0000 20-15-406-007-0000 20-15-406-007-0000 20-15-406-007-0000 20-15-406-007-0000 20-15-406-007-0000 20-16-405-046-0000 20-16-405-046-0000 20-16-409-004-0000 20-16-409-004-0000 20-16-409-004-0000 | 825 W 50TH PL 700 E 63RD ST 1403 E 65TH PL 6447 S KIMBARK AVE 6441 S COTTAGE GROVE AVE 6328 S GREENWOOD AVE 6328 S GREENWOOD AVE 6328 S GREENWOOD AVE 6315 S DREXEL AVE 835 E 63RD ST 6300 S GREENWOOD AVE 1154 E 63RD ST 6239 S GREENWOOD AVE 1154 E 63RD ST 6239 S GREENWOOD AVE 6236 S KIMBARK AVE 6066 S STATE ST 6107 S STEWART AVE 5701 S INDIANA AVE 5624 S EMBRALD AVE 5845 S HALSTED ST 6255 S STATE ST 325 W 61ST ST 6145 S PRINCETON AVE 5801 S INDIANA AVE 6048 S ST LAWRENCE AVE 6048 S ST LAWRENCE AVE 6048 S ST CHAWRENCE AVE 6045 S CHAMPLAIN AVE 6159 S RHODES AVE 5930 S LAFAVETTE AVE 349 W 60TH PL 326 W 58TH ST | Owned by City | | RS-3 B3-3 RM-5 RS-2 B3-2 RT-4 PD 723 B1-3 B1-3 B3-3 PD 723 PD 723 RM-5 C1-2 RS-3 RM-5 C1-2 RS-3 RM-5 RM-5 RM-5 RM-5 RM-5 RM-5 C1-2 RS-3 RM-5 RM-5 RM-5 RM-5 RM-5 RM-5 RM-5 RM-5 | 20 NEW CITY 20 WOODLAWN 20 WASHINGTON PARK 20 ENGLEWOOD 20 WASHINGTON PARK 20 WOODLAWN 20 RIGLEWOOD 20 ENGLEWOOD 20 ENGLEWOOD | Verified Verified Verified Unverified | 2/25/2000 - |
| 20-08-221-013-0000 20-15-422-027-0000 20-13-422-007-0000 20-23-212-016-0000 20-23-102-008-0000 20-23-108-0010 20-23-108-014-0000 20-23-108-010-0000 20-23-108-010-0000 20-23-108-0000 20-13-108-0000 20-14-118-015-0000 20-14-117-009-0000 20-16-415-004-0000 20-15-116-001-0000 20-15-116-001-0000 20-15-112-009-0000 20-15-112-009-0000 20-15-112-009-0000 20-15-122-033-0000 20-15-122-033-0000 20-15-406-007-0000 20-15-406-007-0000 20-15-406-007-0000 20-16-409-004-0000 20-16-409-004-0000 20-16-409-004-0000 20-16-409-004-0000 20-16-409-004-0000 20-16-409-004-0000 20-16-409-004-0000 20-16-409-004-0000 20-16-410-004-0000 20-16-410-004-0000 20-16-410-004-0000 20-16-409-004-0000 20-16-410-004-00000 20-16-410-004-00000 20-16-410-004-00000 20-16-410-004-00000 20-16-410-004-00000 20-16-414-026-0000 | 825 W 50TH PL 700 E 63RD ST 1403 E 65TH PL 6447 S KIMBARK AVE 6441 S COTTAGE GROVE AVE 6328 S GREENWOOD AVE 6328 S GREENWOOD AVE 6328 S GREENWOOD AVE 6315 S DREXEL AVE 833 E 63RD ST 6300 S GREENWOOD AVE 1154 E 63RD ST 6300 S GREENWOOD AVE 6239 S STATE ST 6107 S STEWART AVE 5701 S INDIANA AVE 5645 S HALSTED ST 6255 S STATE ST 325 W 61ST ST 6155 S FRINCETON AVE 5801 S INDIANA AVE 6041 S EBERHART AVE 6041 S EBERHART AVE 6041 S EBERHART AVE 6041 S CHAMPLAIN AVE | Owned by City | | RS-3 B3-3 RM-5 RS-2 B3-2 RT-4 PD 723 B1-3 B3-3 PD 723 PD 723 RM-5 C1-2 RS-3 RM-5 RS-3 RM-5 RS-3 RS-3 RS-3 RM-5 RM-5 RS-3 RS-3 RS-3 RS-3 RM-5 RS-3 RS-3 RS-3 RS-3 RS-3 RS-3 RS-3 RS-3 | 20 NEW CITY 20 WOODLAWN 20 WASHINGTON PARK 20 ENGLEWOOD 20 WASHINGTON PARK 20 WOODLAWN 20 WASHINGTON PARK 20 ENGLEWOOD | Verified Verified Verified Unverified | 2/25/2000 - |
| 20-08-221-013-0000 20-15-402-007-0000 20-13-402-007-0000 20-23-102-008-0000 20-23-102-008-0000 20-23-106-043-0000 20-23-108-014-0000 20-23-108-014-0000 20-23-104-003-0000 20-23-104-003-0000 20-13-104-038-0000 20-14-318-015-0000 20-14-318-015-0000 20-16-414-037-0000 20-16-414-037-0000 20-16-415-004-0000 20-15-116-001-0000 20-16-100-059-0000 20-16-415-021-0000 20-16-415-021-0000 20-16-415-021-0000 20-15-312-025-0000 20-16-415-021-0000 20-15-403-017-0000 20-15-403-017-0000 20-15-406-007-0000 20-15-406-007-0000 20-15-406-007-0000 20-16-409-004-0000 20-16-209-015-0000 20-16-419-004-0000 20-16-209-015-00000 20-16-141-026-00000 20-15-141-026-00000 20-15-141-026-00000 20-15-141-026-00000 20-15-141-026-00000 20-15-141-026-00000 | 825 W SOTH PL 700 E 63RD ST 1403 E 65TH PL 6447 S KIMBARK AVE 6441 S COTTAGE GROVE AVE 6328 S GREENWOOD AVE 6328 S GREENWOOD AVE 6328 S GREENWOOD AVE 6315 S DREXEL AVE 835 E 63RD ST 6300 S GREENWOOD AVE 1154 E 63RD ST 6239 S GREENWOOD AVE 6236 S KIMBARK AVE 6066 S STATE ST 6107 S STEWART AVE 5701 S INDIANA AVE 5624 S EMERALD AVE 5845 S HAJSTED ST 6255 S STATE ST 6255 S STATE ST 6256 S FRINCETON AVE 5801 S INDIANA AVE 6041 S EBERHART AVE 6041 S EBERHART AVE 6045 S CHAMPLAIN AVE 6045 S CHAMPLAIN AVE 6045 S CHAMPLAIN AVE 6199 S RHODES AVE 5930 S LEATAWETTE AVE 6199 S RHODES AVE 5930 S LEATAWETTE AVE 1326 W 58TH ST 6130 S EVANS AVE 5525 S HALSTED ST | Owned by City | | RS-3 B3-3 RM-5 RS-2 B3-2 RT-4 PD 723 B1-3 B3-3 PD 723 PD 723 RM-5 C1-2 RS-3 RM-5 RS-3 RM-5 RS-3 RM-5 RS-3 RM-5 RS-3 RM-5 RS-3 RM-5 RS-3 RM-5 RS-3 RM-5 RS-3 RM-5 RS-3 RM-5 RS-3 RM-5 RS-3 RM-5 RS-3 RM-5 RS-3 RM-5 RS-3 RM-5 RS-3 RM-5 RS-3 RM-5 RS-3 RM-5 RS-3 RM-5 RS-3 RM-5 RS-3 RM-5 RS-3 RM-5 RS-3 RM-5 RS-3 RM-5 RS-3 RM-5 RS-3 RM-5 RS-3 RM-5 RS-3 RM-5 RS-3 RM-5 RS-3 RM-5 RS-3 RM-5 RS-3 RM-5 RS-3 RM-5 RS-3 RM-5 RS-3 RM-5 RS-3 RM-5 RS-3 RM-5 RS-3 RM-5 RS-3 RM-5 RS-3 RM-5 RS-3 RM-5 RS-3 RM-5 RS-3 RM-5 RS-3 RM-5 RS-3 RM-5 RS-3 RM-5 RS-3 RM-5 RS-3 RM-5 RS-3 RM-5 RS-3 RM-5 RS-3 RM-5 RS-3 RM-5 RS-3 RM-5 RS-3 RS-3 RM-5 RS-3 RS-3 RM-5 RS-3 RS-3 RM-5 RS-3 RS-3 RS-3 RS-3 RS-3 RS-3 RS-3 RS-3 | 20 NEW CITY 20 WOODLAWN 20 WASHINGTON PARK 20 ENGLEWOOD 20 WASHINGTON PARK 20 ENGLEWOOD 20 ENGLEWOOD 20 WASHINGTON PARK 20 WOODLAWN 20 ENGLEWOOD 20 ENGLEWOOD 20 ENGLEWOOD 20 ENGLEWOOD 20 ENGLEWOOD | Verified Verified Verified Unverified | 2/25/2000 - |
| 20-08-221-013-0000 20-15-422-027-0000 20-13-422-007-0000 20-23-212-016-0000 20-23-102-008-0000 20-23-108-0010 20-23-108-014-0000 20-23-108-010-0000 20-23-108-010-0000 20-23-108-0000 20-13-108-0000 20-14-118-015-0000 20-14-117-009-0000 20-16-415-004-0000 20-15-116-001-0000 20-15-116-001-0000 20-15-112-009-0000 20-15-112-009-0000 20-15-112-009-0000 20-15-122-033-0000 20-15-122-033-0000 20-15-406-007-0000 20-15-406-007-0000 20-15-406-007-0000 20-16-409-004-0000 20-16-409-004-0000 20-16-409-004-0000 20-16-409-004-0000 20-16-409-004-0000 20-16-409-004-0000 20-16-409-004-0000 20-16-409-004-0000 20-16-410-004-0000 20-16-410-004-0000 20-16-410-004-0000 20-16-409-004-0000 20-16-410-004-00000 20-16-410-004-00000 20-16-410-004-00000 20-16-410-004-00000 20-16-410-004-00000 20-16-414-026-0000 | 825 W 50TH PL 700 E 63RD ST 1403 E 65TH PL 6447 S KIMBARK AVE 6441 S COTTAGE GROVE AVE 6328 S GREENWOOD AVE 6328 S GREENWOOD AVE 6328 S GREENWOOD AVE 6315 S DREXEL AVE 833 E 63RD ST 6300 S GREENWOOD AVE 1154 E 63RD ST 6300 S GREENWOOD AVE 6239 S STATE ST 6107 S STEWART AVE 5701 S INDIANA AVE 5645 S HALSTED ST 6255 S STATE ST 325 W 61ST ST 6155 S FRINCETON AVE 5801 S INDIANA AVE 6041 S EBERHART AVE 6041 S EBERHART AVE 6041 S EBERHART AVE 6041 S CHAMPLAIN AVE | Owned by City | | RS-3 B3-3 RM-5 RS-2 B3-2 RT-4 PD 723 B1-3 B3-3 PD 723 PD 723 RM-5 C1-2 RS-3 RM-5 RS-3 RM-5 RS-3 RS-3 RS-3 RM-5 RM-5 RS-3 RS-3 RS-3 RS-3 RM-5 RS-3 RS-3 RS-3 RS-3 RS-3 RS-3 RS-3 RS-3 | 20 NEW CITY 20 WOODLAWN 20 WASHINGTON PARK 20 ENGLEWOOD 20 ENGLEWOOD 20 ENGLEWOOD 20 ENGLEWOOD 20 ENGLEWOOD 20 ENGLEWOOD 20 WASHINGTON PARK 20 OODLAWN 20 WOODLAWN 20 ENGLEWOOD 20 ENGLEWOOD 20 ENGLEWOOD 20 ENGLEWOOD 20 WOODLAWN 20 WOODLAWN 20 WOODLAWN 20 WOODLAWN 20 ENGLEWOOD 20 ENGLEWOOD 20 ENGLEWOOD 20 ENGLEWOOD | Verified Verified Verified Unverified | 2/25/2000 - |
| 20-08-221-013-0000 20-15-422-027-0000 20-13-220-003-0000 20-23-1012-008-0000 20-23-102-008-0000 20-23-108-010-0000 20-23-108-010-0000 20-23-104-003-0000 20-23-104-003-0000 20-23-101-039-0000 20-14-318-015-0000 20-14-318-015-0000 20-14-317-009-0000 20-16-415-004-0000 20-15-116-001-0000 20-15-312-005-0000 20-15-312-025-0000 20-16-312-03-0000 20-15-312-03-0000 20-15-312-03-0000 20-15-404-032-0000 20-15-404-032-0000 20-15-406-007-0000 20-15-406-007-0000 20-15-406-007-0000 20-15-406-007-0000 20-15-406-007-0000 20-15-406-007-0000 20-15-414-018-0000 20-16-409-004-0000 20-16-409-004-0000 20-16-419-0000 20-16-419-0000 20-16-419-0000 20-16-419-0000 20-16-419-0000 20-16-419-0000 20-16-419-0000 20-16-410-0000 20-16-410-00000 20-16-410-00000 20-16-410-00000 | 825 W 50TH PL 700 E 63RD ST 1403 E 65TH PL 6447 S KIMBARK AVE 6441 S COTTAGE GROVE AVE 6328 S GREENWOOD AVE 6328 S GREENWOOD AVE 6328 S GREENWOOD AVE 6328 S GREENWOOD AVE 154 E 63RD ST 6300 S GREENWOOD AVE 1154 E 63RD ST 6239 S GREENWOOD AVE 6236 S KIMBARK AVE 6066 S STATE ST 6107 S STEWART AVE 5701 S INDIANA AVE 5845 S HALSTED ST 6255 S STATE ST 325 W 61ST ST 6145 S PRINCETON AVE 5801 S INDIANA AVE 6048 S ST LAWRENCE AVE 6049 S ST LAWRENCE AVE 6045 S CHAMPLAIN AVE 6159 S RHODES AVE 5930 S LAFAYETTE AVE 349 W 60TH PL 326 W 58TH ST 6130 S EVANS AVE 5525 S HALSTED ST 5751 S UNION AVE | Owned by City | | RS-3 B3-3 RM-5 RS-2 B3-2 RT-4 PD 723 B1-3 B3-3 PD 723 PD 723 PD 723 RM-5 C1-2 RS-3 RM-5 C1-2 RS-3 RM-5 RM-5 RM-5 RM-5 RM-5 RM-5 RM-5 RM-5 | 20 NEW CITY 20 WOODLAWN 20 WASHINGTON PARK 20 ENGLEWOOD 20 WASHINGTON PARK 20 WOODLAWN 20 ENGLEWOOD 20 ENGLEWOOD 20 ENGLEWOOD | Verified Verified Verified Verified Unverified | 2/25/2000 - 10/28/1998 |
| 20-08-221-013-0000 20-15-422-027-0000 20-13-220-003-0000 20-23-102-008-0000 20-23-102-008-0000 20-23-108-010-0000 20-23-108-010-0000 20-23-108-010-0000 20-23-108-010-0000 20-23-106-038-0000 20-14-318-015-0000 20-14-317-009-0000 20-14-317-009-0000 20-16-415-004-0000 20-15-116-001-0000 20-15-312-025-0000 20-16-312-025-0000 20-16-312-03-0000 20-15-312-03-0000 20-15-312-03-0000 20-15-404-032-0000 20-15-404-032-0000 20-15-406-007-0000 20-15-406-007-0000 20-15-406-007-0000 20-15-414-026-0000 20-15-414-026-0000 20-15-414-026-0000 20-16-140-0000 20-16-140-0000 20-16-140-00000 20-16-140-0000 20-16-140-0000 20-16-140-0000 20-16-140-0000 20-16-140-0000 20-16-140-0000 20-16-140-0000 20-16-140-0000 20-16-140-0000 20-16-140-0000 20-16-140-0000 20-16-140-00000 20-16-11-007-0000 20-09-111-007-0000 20-09-111-007-0000 | 825 W 50TH PL 700 E 63RD ST 1403 E 65TH PL 6447 S KIMBARK AVE 6441 S COTTAGE GROVE AVE 6328 S GREENWOOD AVE 6328 S GREENWOOD AVE 6328 S GREENWOOD AVE 6315 S DREXEL AVE 8335 E 63RD ST 6300 S GREENWOOD AVE 1154 E 63RD ST 6300 S GREENWOOD AVE 6239 S KIMBARK AVE 6066 S STATE ST 6107 S STEWART AVE 5701 S INDIANA AVE 5841 S T STEWART AVE 5701 S INDIANA AVE 5845 S HALSTED ST 6145 S PRINCETON AVE 5801 S INDIANA AVE 6048 S ST LAWRENCE AVE 6048 S ST LAWRENCE AVE 6045 S CHAMPLAIN AVE 6159 S RHODES AVE 5300 S LAFAYETTE AVE 349 W 60TH PL 326 W 58TH ST 6130 S EVANS AVE 5525 S HALSTED ST 5751 S UNION AVE 5003 S ASHLAND AVE | Owned by City | | RS-3 B3-3 RM-5 RS-2 B3-2 RT-4 PD 723 B1-3 B3-3 PD 723 PD 723 PD 723 RM-5 C1-2 RS-3 RM-5 C1-2 RS-3 RM-5 RS-3 RM-5 B3-3 RM-5 B3-3 RM-5 B3-3 RM-5 B3-3 RM-5 B3-3 RM-5 B3-3 RM-5 B3-3 RM-5 B3-3 RM-5 B3-3 RM-5 B3-3 RM-5 B3-3 RM-5 B3-3 RM-5 B3-3 RM-5 B3-3 RM-5 B3-3 RM-5 B3-3 RM-5 B3-3 RM-5 B3-3 RM-5 B3-3 RM-5 B3-3 RM-5 B3-3 RM-5 B3-3 RM-5 B3-3 RM-5 B3-3 RM-5 B3-3 RM-5 B3-3 RM-5 B3-3 RM-5 B3-3 RM-5 B3-3 RM-5 B3-3 RM-5 B3-3 RM-5 B3-3 RM-5 B3-3 RM-5 B3-3 RM-5 B3-3 RM-5 B3-3 RM-5 B3-3 RM-5 B3-3 RM-5 B3-3 RM-5 B3-3 RM-5 B3-3 RM-5 B3-3 RM-5 B3-3 RM-5 B3-3 RM-5 B3-3 RM-5 B3-3 RM-5 B3-3 RM-5 B3-3 RM-5 B3-3 RM-5 B3-3 RM-5 B3-3 RM-5 B3-3 RM-5 B3-3 RM-5 B3-3 RM-5 B3-3 RM-5 B3-3 RM-5 B3-3 RM-5 B3-3 RM-5 B3-3 RM-5 RS-3 RS-3 RS-3 RS-3 RS-3 RS-3 RS-3 RS-3 | 20 NEW CITY 20 WOODLAWN 20 WASHINGTON PARK 20 ENGLEWOOD 20 PASHINGTON PARK 20 ENGLEWOOD 20 WASHINGTON PARK 20 ENGLEWOOD 20 WASHINGTON PARK 20 ENGLEWOOD 20 WASHINGTON PARK 20 WOODLAWN 20 ENGLEWOOD 20 NEW CITY 20 NEW CITY | Verified Verified Verified Unverified | 2/25/2000 - 10/28/1998 |
| 20-08-221-013-0000 20-15-422-027-0000 20-13-422-007-0000 20-23-212-016-0000 20-23-102-008-0000 20-23-106-043-0000 20-23-108-014-0000 20-23-108-03-0000 20-23-108-03-0000 20-23-106-038-0000 20-13-106-038-0000 20-14-318-015-0000 20-14-317-009-0000 20-16-415-0000 20-16-141-0000 20-16-141-0000 20-16-115-001-0000 20-15-116-001-0000 20-15-116-001-0000 20-15-116-001-0000 20-15-112-0000 20-16-148-004-0000 20-15-122-033-0000 20-15-406-007-0000 20-15-406-007-0000 20-16-419-004-0000 20-16-419-004-0000 20-16-419-004-0000 20-16-419-004-0000 20-16-100-008-0000 20-16-110-008-0000 20-16-114-021-0000 20-08-124-002-0000 20-09-111-007-0000 20-09-111-007-0000 20-09-111-007-0000 20-09-111-007-0000 20-09-111-007-0000 20-09-111-007-0000 20-09-111-007-0000 | 825 W 50TH PL 700 E 63RD ST 1403 E 65TH PL 6447 S KIMBARK AVE 6441 S COTTAGE GROVE AVE 6328 S GREENWOOD AVE 6328 S GREENWOOD AVE 6328 S GREENWOOD AVE 6315 S DRXELA AVE 833 E 63RD ST 6300 S GREENWOOD AVE 1154 E 63RD ST 6300 S GREENWOOD AVE 6236 S KIMBARK AVE 6066 S STATE ST 6107 S STEWART AVE 5701 S INDIANA AVE 5624 S EMERALD AVE 5845 S HALSTED ST 6255 S STATE ST 325 W 61ST ST 6145 S PRINCETON AVE 5801 S INDIANA AVE 6041 S EBERHART AVE 6048 S ST LAWRENCE AVE 6049 S ST LAWRENCE AVE 5930 S LAFAYETTE AVE 349 W 60TH PL 326 W 58TH ST 6130 S EVANS AVE 5525 S HALSTED ST 5751 S UNION AVE 5003 S ASHLAND AVE 4947 S HALSTED ST 5751 S UNION AVE 5003 S ASHLAND AVE 4947 S HALSTED ST 752 W 507P PL 5121 S ELIZABETH ST | Owned by City | | RS-3 B3-3 RM-5 RS-2 B3-2 RT-4 PD 723 B1-3 B3-3 PD 723 PD 723 PD 723 RM-5 C1-2 RS-3 RM-5 RS-3 RM-5 RS-3 RM-5 RM-5 RM-5 RM-5 RM-5 RS-3 RM-5 RM-5 RS-3 RM-5 RM-5 RM-5 RM-5 RM-5 RM-5 RM-5 RM-5 | 20 NEW CITY 20 WOODLAWN 20 WASHINGTON PARK 20 ENGLEWOOD 20 WOODLAWN 20 WOODLAWN 20 WOODLAWN 20 WOODLAWN 20 WOODLAWN 20 FINGLEWOOD 20 ENGLEWOOD 20 ENGLEW | Verified Verified Verified Unverified | 2/25/2000 - 10/28/1998 |
| 20-08-221-013-0000 20-15-422-027-0000 20-15-422-027-0000 20-23-212-016-0000 20-23-102-008-0000 20-23-102-008-0000 20-23-108-014-0000 20-23-104-003-0000 20-23-104-003-0000 20-23-104-038-0000 20-14-110-038-0000 20-14-117-009-0000 20-14-412-020-0000 20-16-415-004-0000 20-15-116-001-0000 20-16-116-001-0000 20-16-120-009-0000 20-16-120-009-0000 20-16-120-009-0000 20-15-120-033-0000 20-15-120-033-0000 20-15-404-032-0000 20-15-404-032-0000 20-15-414-032-0000 20-15-414-032-0000 20-15-414-032-0000 20-15-414-032-0000 20-15-414-032-0000 20-15-414-032-0000 20-16-418-004-0000 20-16-418-004-0000 20-16-418-004-0000 20-16-418-004-0000 20-16-418-004-0000 20-16-418-004-0000 20-16-418-004-0000 20-16-418-004-0000 20-16-418-004-0000 20-16-418-004-0000 20-16-418-004-0000 20-16-114-021-0000 20-08-114-007-0000 20-09-111-007-0000 20-08-307-011-0000 20-08-307-011-0000 | 825 W 50TH PL 700 E 63RD ST 1403 E 65TH PL 6447 S KIMBARK AVE 6441 S COTTAGE GROVE AVE 6328 S GREENWOOD AVE 6328 S GREENWOOD AVE 6328 S GREENWOOD AVE 6315 S DREXEL AVE 835 E 63RD ST 6300 S GREENWOOD AVE 1154 E 63RD ST 6239 S GREENWOOD AVE 1154 E 63RD ST 6239 S GREENWOOD AVE 154 E 63RD ST 6239 S GREENWOOD AVE 6236 S KIMBARK AVE 6066 S STATE ST 6107 S STEWART AVE 5701 S INDIANA AVE 5624 S EMRALD AVE 5845 S HALSTED ST 6255 S STATE ST 325 W 61ST ST 6145 S PRINCETON AVE 5801 S INDIANA AVE 6041 S EBERHART AVE 6048 S ST LAWRENCE AVE 6048 S ST LAWRENCE AVE 6048 S ST LAWRENCE AVE 6049 S GOTOP PL 326 W 58TH ST 6130 S EVANS AVE 5525 S HALSTED ST 5751 S UNION AVE 6003 S CHANDPLAIN AVE 6159 S RHODES AVE 5930 S LAFAVETTE AVE 349 W 60TH PL 326 W 58TH ST 6130 S EVANS AVE 5525 S HALSTED ST 5751 S UNION AVE 6003 S CHAND AVE 4947 S HALSTED ST 742 W 50TH PL 5121 S ELIZABETH ST | Owned by City | | RS-3 B3-3 RM-5 RS-2 B3-2 RT-4 PD 723 B1-3 B3-3 PD 723 PD 723 RM-5 C1-2 RS-3 RM-5 C1-2 RS-3 RM-5 RM-5 RM-5 RM-5 RM-5 RM-5 RM-5 RM-5 | 20 NEW CITY 20 WOODLAWN 20 WASHINGTON PARK 20 ENGLEWOOD 20 WASHINGTON PARK 20 WOODLAWN 20 ENGLEWOOD 20 NEW CITY | Verified Verified Verified Unverified | 2/25/2000 - 10/28/1998 |
| 20-08-221-013-0000 20-15-422-027-0000 20-13-220-003-0000 20-23-212-016-0000 20-23-102-008-0000 20-23-102-008-0000 20-23-108-014-0000 20-23-104-003-0000 20-23-104-003-0000 20-23-106-038-0000 20-14-318-015-0000 20-14-318-015-0000 20-14-317-009-0000 20-16-415-004-0000 20-15-116-001-0000 20-15-116-001-0000 20-15-312-025-0000 20-16-312-025-0000 20-16-312-03-0000 20-15-312-03-0000 20-15-312-03-0000 20-15-312-03-0000 20-15-404-032-0000 20-15-404-032-0000 20-15-404-032-0000 20-15-404-032-0000 20-15-414-026-0000 20-15-414-026-0000 20-15-414-026-0000 20-15-414-026-0000 20-16-100-008-0000 20-15-114-021-0000 20-16-110-0000 20-16-110-0000 20-16-110-0000 20-16-110-0000 20-16-110-0000 20-16-110-0000 20-16-110-0000 20-16-110-0000 20-09-111-007-0000 20-09-111-007-0000 20-08-307-011-00000 20-08-307-011-00000 20-08-307-011-00000 20-08-307-011-00000 20-08-307-011-00000 20-08-307-011-00000 20-08-307-011-00000 20-08-307-011-00000 20-08-307-011-00000 20-08-307-011-00000 20-08-307-011-00000 20-08-307-011-00000 | 825 W 50TH PL 700 E 63RD ST 1403 E 65TH PL 6447 S KIMBARK AVE 6441 S COTTAGE GROVE AVE 6328 S GREENWOOD AVE 6328 S GREENWOOD AVE 6328 S GREENWOOD AVE 6315 S DREXEL AVE 833 E 63RD ST 6300 S GREENWOOD AVE 1154 E 63RD ST 6300 S GREENWOOD AVE 6239 S KIMBARK AVE 6066 S STATE ST 6107 S STEWART AVE 5701 S INDIANA AVE 5624 S EMBRALD AVE 5845 S HALSTED ST 6255 S STATE ST 325 W 61ST ST 6145 S PRINCETON AVE 5801 S INDIANA AVE 6041 S EBERHART AVE 6048 S ST LAWRENCE AVE 6048 S ST LAWRENCE AVE 6045 S CHAMPLAIN AVE 6159 S RHODES AVE 5390 S LAFAYETTE AVE 349 W 60TH PL 326 W 58TH ST 6130 S EVANS AVE 5525 S HALSTED ST 5751 S UNION AVE 5033 S ASHLAND AVE 4947 S HALSTED ST 742 W 50TH PL 5121 S ELIZABETH ST 5123 S ELIZABETH ST 5123 S ELIZABETH ST 5123 S ELIZABETH ST | Owned by City | | RS-3 B3-3 RM-5 RS-2 B3-2 RT-4 PD 723 B1-3 B3-3 PD 723 RM-5 C1-2 RS-3 RM-5 C1-2 RS-3 RM-5 B3-3 RM-5 B3-3 RM-5 B3-3 RM-5 B3-3 RM-5 B3-3 RM-5 B3-3 RM-5 B3-3 RM-5 B3-3 RM-5 B3-3 RM-5 B3-3 RM-5 B3-3 RM-5 B3-3 RM-5 B3-3 RM-5 B3-3 RM-5 B3-3 RM-5 B3-3 RM-5 B3-3 RM-5 B3-3 RM-5 B3-3 RM-5 B3-3 RM-5 B3-3 RM-5 B3-3 RM-5 B3-3 RM-5 B3-3 RM-5 B3-3 RM-5 B3-3 RM-5 B3-3 RM-5 B3-3 RM-5 B3-3 RM-5 B3-3 RM-5 B3-3 RM-5 B3-3 RM-5 B3-3 RM-5 B3-3 RM-5 B3-3 RM-5 B3-3 RM-5 B3-3 RM-5 B3-3 RM-5 B3-3 RM-5 B3-3 RM-5 B3-3 RM-5 B3-3 RM-5 B3-3 RM-5 B3-3 RM-5 B3-3 RM-5 B3-3 RM-5 B3-3 RM-5 B3-3 RM-5 B3-3 RM-5 B3-3 RM-5 B3-3 RM-5 B3-3 RM-5 B3-3 RM-5 B3-3 RM-5 B3-3 RM-5 RM-5 B3-3 RM-5 RM-5 RM-5 RM-5 RM-5 RM-5 RM-5 RM-5 | 20 NEW CITY 20 WOODLAWN 20 WASHINGTON PARK 20 ENGLEWOOD 20 ENGLEWOOD 20 ENGLEWOOD 20 ENGLEWOOD 20 WASHINGTON PARK 20 ENGLEWOOD 20 WASHINGTON PARK 20 ENGLEWOOD 20 WASHINGTON PARK 20 WOODLAWN 20 ENGLEWOOD 20 NEW CITY | Verified Verified Verified Unverified | 2/25/2000 - 10/28/1998 |
| 20-08-221-013-0000 20-15-422-027-0000 20-13-422-003-0000 20-23-212-016-0000 20-23-102-008-0000 20-23-106-043-0000 20-23-108-014-0000 20-23-108-03-0000 20-23-108-03-0000 20-23-106-038-0000 20-13-106-038-0000 20-14-318-015-0000 20-14-317-009-0000 20-16-415-0000 20-16-141-0000 20-16-141-0000 20-16-115-001-0000 20-15-116-001-0000 20-15-116-001-0000 20-15-116-001-0000 20-15-112-0000 20-16-148-004-0000 20-15-122-033-0000 20-15-408-007-0000 20-15-408-007-0000 20-15-410-018-0000 20-16-419-004-0000 20-16-419-004-0000 20-16-419-004-0000 20-16-110-008-0000 20-16-110-008-0000 20-16-114-021-0000 20-08-124-002-0000 20-09-111-007-00000 20-09-011-007-00000 20-08-307-011-0000 20-08-307-011-0000 20-08-307-011-0000 20-08-307-011-0000 20-08-307-011-0000 20-08-307-011-0000 20-08-307-011-00000 20-08-307-011-00000 20-08-307-011-00000 20-08-307-011-00000 20-08-307-011-00000 20-08-307-011-00000 20-08-307-011-00000 20-08-307-011-00000 20-08-307-011-00000 20-08-307-011-00000 20-08-307-011-00000 20-08-307-011-00000 20-08-307-011-00000 | 825 W 50TH PL 700 E 63RD ST 1403 E 65TH PL 6447 S KIMBARK AVE 6441 S COTTAGE GROVE AVE 6328 S GREENWOOD AVE 6328 S GREENWOOD AVE 6328 S GREENWOOD AVE 6315 S DREXEL AVE 833 E 63RD ST 6300 S GREENWOOD AVE 1154 E 63RD ST 6300 S GREENWOOD AVE 6236 S KIMBARK AVE 6066 S STATE ST 6107 S STEWART AVE 5701 S INDIANA AVE 5624 S EMERALD AVE 5845 S HALSTED ST 6255 S STATE ST 325 W 61ST ST 645 S PRINCETON AVE 5801 S INDIANA AVE 6041 S EBERHART AVE 6041 S EBERHART AVE 6048 S ST LAWRENCE AVE 6048 S ST LAWRENCE AVE 6049 S STATE ST 329 W 60TH PL 326 W 58TH ST 6150 S C HAMPLAIN AVE 6159 S RHODES AVE 5525 S HALSTED ST 5751 S UNION AVE 5003 S ASHLAND AVE 5003 S ASHLAND AVE 5003 S ASHLAND AVE 5003 S ASHLAND AVE 5121 S ELIZABETH ST 5123 S ELIZABETH ST 5123 S ELIZABETH ST 5121 S ELIZABETH ST 5121 S ELIZABETH ST 51204 W 52ND ST | Owned by City | | RS-3 B3-3 RM-5 RS-2 B3-2 RT-4 PD 723 B1-3 B3-3 PD 723 PD 723 RM-5 RM-5 RM-5 RM-5 RM-5 RS-3 RM-5 RS-3 RM-5 RM-5 RM-5 RM-5 RM-5 RS-3 RM-5 RS-3 RM-5 RM-5 RM-5 RM-5 RM-5 RM-5 RM-5 RM-5 | 20 NEW CITY 20 WOODLAWN 20 WASHINGTON PARK 20 ENGLEWOOD 20 WOODLAWN 20 WOODLAWN 20 WOODLAWN 20 WOODLAWN 20 WOODLAWN 20 FORGLEWOOD 20 ENGLEWOOD 20 | Verified Verified Verified Unverified | 2/25/2000 - 10/28/1998 |
| 20-08-221-013-0000 20-15-422-027-0000 20-13-220-003-0000 20-23-212-016-0000 20-23-102-008-0000 20-23-106-043-0000 20-23-108-014-0000 20-23-104-003-0000 20-23-104-003-0000 20-23-104-038-0000 20-13-10-038-0000 20-14-11-038-0000 20-14-11-0000 20-14-11-0000 20-16-14-0000 20-16-11-0000 20-16-11-0000 20-16-120-0000 20-16-120-0000 20-16-120-0000 20-16-120-0000 20-16-120-0000 20-16-120-0000 20-16-120-0000 20-16-120-0000 20-16-120-0000 20-16-120-0000 20-16-120-0000 20-16-120-0000 20-16-120-0000 20-16-120-0000 20-15-404-032-0000 20-15-404-032-0000 20-15-414-012-0000 20-16-405-046-0000 20-16-405-046-0000 20-16-405-046-0000 20-16-114-021-0000 20-16-114-021-0000 20-16-114-021-0000 20-16-114-021-0000 20-16-114-021-0000 20-08-307-011-0000 20-08-307-011-0000 20-08-307-013-0000 20-15-110-027-0000 20-08-307-013-0000 20-08-307-013-0000 20-08-307-013-0000 20-08-307-013-0000 20-08-307-013-0000 20-08-307-013-0000 | 825 W 50TH PL 700 E 63RD ST 1403 E 65TH PL 6447 S KIMBARK AVE 6441 S COTTAGE GROVE AVE 6328 S GREENWOOD AVE 6328 S GREENWOOD AVE 6328 S GREENWOOD AVE 6328 S GREENWOOD AVE 154 E 63RD ST 6300 S GREENWOOD AVE 154 E 63RD ST 6239 S GREENWOOD AVE 6236 S KIMBARK AVE 6066 S STATE ST 6107 S STEWART AVE 5701 S INDIANA AVE 5701 S INDIANA AVE 5845 S HALSTED ST 6255 S STATE ST 325 W 61ST ST 6145 S PRINCETON AVE 5801 S INDIANA AVE 6041 S EBERHART AVE 6048 S C TAMPRINCE AVE 6049 W 607H PL 326 W 58TH ST 6130 S EVANS AVE 5525 S HALSTED ST 7571 S UNION AVE 5003 S ASHLAND AVE 4047 S HALSTED ST 742 W 507H PL 5121 S ELIZABETH ST 5123 S ELIZABETH ST 5123 S ELIZABETH ST 5124 S ELIZABETH ST 5124 S ELIZABETH ST | Owned by City | | RS-3 B3-3 RM-5 RS-2 B3-2 RT-4 PD 723 B1-3 B3-3 PD 723 PD 723 RM-5 C1-2 RS-3 RM-5 C1-2 RS-3 RM-5 RM-5 RS-3 RM-5 RS-3 RM-5 RS-3 RM-5 RS-3 RM-5 RS-3 RM-5 RM-5 RS-3 RM-5 RM-5 RM-5 RM-5 RM-5 RM-5 RM-5 RM-5 | 20 NEW CITY 20 WOODLAWN 20 WASHINGTON PARK 20 ENGLEWOOD 20 WASHINGTON PARK 20 WOODLAWN 20 ENGLEWOOD 20 ENG | Verified Verified Verified Unverified | 2/25/2000 - 10/28/1998 |
| 20-08-221-013-0000 20-15-422-027-0000 20-13-220-003-0000 20-23-102-008-0000 20-23-102-008-0000 20-23-106-043-0000 20-23-108-010-0000 20-23-104-003-0000 20-23-104-003-0000 20-23-106-038-0000 20-14-318-015-0000 20-14-318-015-0000 20-14-318-015-0000 20-14-317-009-0000 20-16-415-004-0000 20-15-116-001-0000 20-15-116-001-0000 20-15-312-025-0000 20-16-312-025-0000 20-15-312-025-0000 20-15-418-004-0000 20-15-404-032-0000 20-15-404-032-0000 20-15-404-032-0000 20-15-404-032-0000 20-15-414-026-0000 20-15-414-026-0000 20-15-414-026-0000 20-15-414-026-0000 20-16-100-008-0000 20-15-112-028-0000 20-15-112-028-0000 20-15-313-03-03-03-03-03-03-03-03-03-03-03-03-03 | 825 W 50TH PL 700 E 63RD ST 1403 E 65TH PL 6447 S KIMBARK AVE 6441 S COTTAGE GROVE AVE 6328 S GREENWOOD AVE 6328 S GREENWOOD AVE 6328 S GREENWOOD AVE 6328 S GREENWOOD AVE 6315 S DREXEL AVE 8335 E 63RD ST 6300 S GREENWOOD AVE 1154 E 63RD ST 6300 S GREENWOOD AVE 6239 S KIMBARK AVE 6066 S STATE ST 6107 S STEWART AVE 5701 S INDIANA AVE 5624 S EMBRALD AVE 5845 S HALSTED ST 6255 S STATE ST 325 W 61ST ST 6145 S PRINCETON AVE 5801 S INDIANA AVE 6041 S EBERHART AVE 6048 S ST LAWRENCE AVE 6048 S ST LAWRENCE AVE 6045 S CHAMPLAIN AVE 5325 W 61ST ST 5130 S CHAMPLAIN AVE 5326 W 61ST FS 515 S LINDES AVE 5330 S LAFAYETTE AVE 349 W 60TH PL 326 W 58TH ST 6130 S EVANS AVE 5525 S HALSTED ST 5751 S UNION AVE 5033 S ASHLAND AVE 4947 S HALSTED ST 742 W 50TH PL 5121 S ELIZABETH ST 1224 S ELIZABETH ST 1226 V SAND ST | Owned by City | | RS-3 B3-3 RM-5 RS-2 B3-2 RT-4 PD 723 B1-3 B3-3 PD 723 RM-5 C1-2 RS-3 RM-5 C1-2 RS-3 RM-5 RM-5 B3-3 RM-5 B3-3 RM-5 B3-3 RM-5 B3-3 RM-5 B3-3 RM-5 B3-3 RM-5 B3-3 RM-5 B3-3 RM-5 B3-3 RM-5 B3-3 RM-5 B3-3 RM-5 B3-3 RM-5 B3-3 RM-5 B3-3 RM-5 B3-3 RM-5 B3-3 RM-5 RM-5 B3-3 RM-5 B3-3 RM-5 B3-3 RM-5 B3-3 RM-5 B3-3 RM-5 B3-3 RM-5 B3-3 RM-5 B3-3 RM-5 B3-3 RM-5 B3-3 RM-5 B3-3 RM-5 B3-3 RM-5 B3-3 RM-5 B3-3 RM-5 B3-3 RM-5 B3-3 RM-5 B3-3 RM-5 B3-3 RM-5 B3-3 RM-5 B3-3 RM-5 B3-3 RM-5 B3-3 RM-5 B3-3 RM-5 B3-3 RM-5 RM-5 RM-5 RM-5 RM-5 RM-5 RM-5 RM-5 | 20 NEW CITY 20 WOODLAWN 20 WASHINGTON PARK 20 ENGLEWOOD 20 ENGLEWOOD 20 ENGLEWOOD 20 ENGLEWOOD 20 WASHINGTON PARK 20 ENGLEWOOD 20 WASHINGTON PARK 20 WOODLAWN 20 ENGLEWOOD 20 PINGLEWOOD 20 PINGLEWOOD 20 PINGLEWOOD 20 PINGLEWOOD 20 PINGLEWOOD 20 NEW CITY | Verified Verified Verified Unverified | 2/25/2000 - 10/28/1998 |
| 20-08-221-013-0000 20-15-422-027-0000 20-13-422-007-0000 20-23-212-016-0000 20-23-102-008-0000 20-23-106-043-0000 20-23-108-014-0000 20-23-108-03-0000 20-23-108-03-0000 20-23-108-03-0000 20-23-108-038-0000 20-13-131-039-0000 20-14-117-009-0000 20-14-117-009-0000 20-16-14-007-0000 20-16-14-007-0000 20-15-116-001-0000 20-15-116-001-0000 20-15-116-001-0000 20-15-116-001-0000 20-15-116-001-0000 20-15-116-001-0000 20-15-116-001-0000 20-15-116-001-0000 20-15-116-001-0000 20-15-116-001-0000 20-15-116-001-0000 20-15-406-007-0000 20-15-406-007-0000 20-16-409-004-0000 20-16-110-008-0000 20-16-110-008-0000 20-16-114-021-0000 20-09-111-007-0000 20-08-307-011-0000 20-08-307-011-0000 20-08-307-011-0000 20-08-307-011-0000 20-08-13-038-0000 20-15-310-027-0000 20-08-13-038-0000 20-15-310-027-0000 20-08-13-038-0000 20-15-100-014-0000 | 825 W 50TH PL 700 E 63RD ST 1403 E 65TH PL 6447 S KIMBARK AVE 6441 S COTTAGE GROVE AVE 6328 S GREENWOOD AVE 6328 S GREENWOOD AVE 6328 S GREENWOOD AVE 6315 S DREXEL AVE 833 E 63RD ST 6300 S GREENWOOD AVE 1154 E 63RD ST 6300 S GREENWOOD AVE 6236 S KIMBARK AVE 6066 S STATE ST 6107 S STEWART AVE 5701 S INDIANA AVE 5624 S EMERALD AVE 5845 S HALSTED ST 6255 S STATE ST 325 W 61ST ST 641 S EMERALD AVE 5801 S INDIANA AVE 6041 S EMERALD AVE 5801 S S TATE ST 325 W 61ST ST 6145 S PRINCETON AVE 5801 S INDIANA AVE 6041 S EBERHART AVE 6048 S ST LAWRENCE AVE 6048 S ST LAWRENCE AVE 6048 S ST LAWRENCE AVE 6049 S ST LAWRENCE AVE 5930 S LAFAYETTE AVE 349 W 60TH PL 326 W 58TH ST 6130 S EVANS AVE 5525 S HALSTED ST 5751 S UNION AVE 5003 S ASHLAND AVE 4947 S HALSTED ST 1242 W 527N D T 5123 S ELIZABETH ST 5123 S ELIZABETH ST 5123 S ELIZABETH ST 5124 S CALUMET AVE 4830 S THROOP ST 5520 S WABASH AVE | Owned by City | | RS-3 B3-3 RM-5 RS-2 B3-2 RT-4 PD 723 B1-3 B3-3 PD 723 PD 723 RM-5 RM-5 RM-5 RM-5 RM-5 RS-3 RM-5 RS-3 RM-5 RM-5 RM-5 RM-5 RM-5 RS-3 RM-5 RS-3 RM-5 RM-5 RM-5 RM-5 RM-5 RM-5 RM-5 RM-5 | 20 NEW CITY 20 WOODLAWN 20 WASHINGTON PARK 20 ENGLEWOOD 20 WASHINGTON PARK 20 ENGLEWOOD 20 ENGLEWOOD 20 ENGLEWOOD 20 WASHINGTON PARK 20 ENGLEWOOD 20 WOODLAWN 20 WOODLAWN 20 WOODLAWN 20 WOODLAWN 20 WOODLAWN 20 FINGLEWOOD 20 ENGLEWOOD 20 ENGLE | Verified Verified Verified Unverified | 2/25/2000 - 10/28/1998 |
| 20-08-221-013-0000 20-15-422-027-0000 20-13-220-003-0000 20-23-212-016-0000 20-23-102-008-0000 20-23-106-043-0000 20-23-108-014-0000 20-23-108-014-0000 20-23-108-014-0000 20-23-106-038-0000 20-13-10-039-0000 20-14-117-009-0000 20-14-412-020-0000 20-16-415-004-0000 20-16-415-004-0000 20-16-116-001-0000 20-16-120-009-0000 20-16-120-009-0000 20-16-120-009-0000 20-15-12-023-0000 20-15-12-03-0000 20-15-12-03-0000 20-15-141-018-0000 20-15-404-032-0000 20-15-404-032-0000 20-15-414-026-0000 20-16-418-004-0000 20-16-418-004-0000 20-16-419-004-0000 20-16-419-004-0000 20-16-419-004-0000 20-16-419-004-0000 20-16-419-004-0000 20-16-419-004-0000 20-16-419-004-0000 20-16-419-004-0000 20-16-419-004-0000 20-16-114-021-0000 20-08-307-011-0000 20-08-307-011-0000 20-08-307-013-0000 20-08-307-013-0000 20-15-110-017-00000 20-08-307-013-0000 20-15-110-017-00000 20-08-307-013-0000 20-15-110-018-0000 20-15-110-018-0000 20-15-110-018-0000 20-15-110-018-0000 20-15-110-018-0000 20-15-100-018-0000 20-15-100-018-0000 20-15-100-018-0000 | 825 W 50TH PL 700 E 63RD ST 1403 E 65TH PL 6447 S KIMBARK AVE 6441 S COTTAGE GROVE AVE 6328 S GREENWOOD AVE 6328 S GREENWOOD AVE 6328 S GREENWOOD AVE 6328 S GREENWOOD AVE 1531 S DREXEL AVE 835 E 63RD ST 6300 S GREENWOOD AVE 154 E 63RD ST 6239 S GREENWOOD AVE 154 E 63RD ST 6239 S GREENWOOD AVE 154 E 63RD ST 6239 S GREENWOOD AVE 6236 S KIMBARK AVE 6066 S STATE ST 6107 S STEWART AVE 5701 S INDIANA AVE 5624 S EMRABLO AVE 5845 S HALSTED ST 6255 S STATE ST 325 W 61ST ST 6145 S PRINCETON AVE 5801 S INDIANA AVE 6041 S EBERHART AVE 6048 S ST LAWRENCE AVE 6048 S C LAWRENCE AVE 6048 S C LAWRENCE AVE 6048 S ST LAWRENCE AVE 6048 S ST LAWRENCE AVE 6048 S C LAWRENCE AVE 6048 S ST LAWRENCE AVE 6049 W 607H PL 326 W 58TH ST 6130 S EVANS AVE 5252 S HALSTED ST 7751 S UNION AVE 5003 S ASHLAND AVE 6049 S FIT PL 5121 S ELIZABETH ST 1224 W 507H PL 5121 S ELIZABETH ST 1224 E SIZABETH ST 1253 S EUZABETH ST 5123 S EUZABETH ST 5124 S EUZABETH ST 5125 S WABASH AVE 5538 S WABASH AVE 5538 S WABASH AVE 5538 S WABASH AVE | Owned by City | | RS-3 B3-3 RM-5 RS-2 B3-2 RT-4 PD 723 B1-3 B3-3 PD 723 PD 723 RM-5 C1-2 RS-3 RM-5 C1-2 RS-3 RM-5 RM-5 RM-5 RS-3 RM-5 RM-5 RS-3 RM-5 RS-3 RM-5 RM-5 RM-5 RM-5 RM-5 RM-5 RM-5 RM-5 | 20 NEW CITY 20 WOODLAWN 20 WASHINGTON PARK 20 ENGLEWOOD 20 ENGLEWOOD 20 ENGLEWOOD 20 ENGLEWOOD 20 ENGLEWOOD 20 ENGLEWOOD 20 WASHINGTON PARK 20 WOODLAWN 20 ENGLEWOOD 2 | Verified Verified Verified Unverified | 2/25/2000 - 10/28/1998 |
| 20-08-221-013-0000 20-15-422-027-0000 20-13-422-007-0000 20-23-212-016-0000 20-23-102-008-0000 20-23-106-043-0000 20-23-108-014-0000 20-23-108-03-0000 20-23-108-03-0000 20-23-108-03-0000 20-23-108-038-0000 20-13-131-039-0000 20-14-117-009-0000 20-14-117-009-0000 20-16-14-007-0000 20-16-14-007-0000 20-15-116-001-0000 20-15-116-001-0000 20-15-116-001-0000 20-15-116-001-0000 20-15-116-001-0000 20-15-116-001-0000 20-15-116-001-0000 20-15-116-001-0000 20-15-116-001-0000 20-15-116-001-0000 20-15-116-001-0000 20-15-406-007-0000 20-15-406-007-0000 20-16-409-004-0000 20-16-110-008-0000 20-16-110-008-0000 20-16-114-021-0000 20-09-111-007-0000 20-08-307-011-0000 20-08-307-011-0000 20-08-307-011-0000 20-08-307-011-0000 20-08-13-038-0000 20-15-310-027-0000 20-08-13-038-0000 20-15-310-027-0000 20-08-13-038-0000 20-15-100-014-0000 | 825 W 50TH PL 700 E 63RD ST 1403 E 65TH PL 6447 S KIMBARK AVE 6441 S COTTAGE GROVE AVE 6328 S GREENWOOD AVE 6328 S GREENWOOD AVE 6328 S GREENWOOD AVE 6328 S GREENWOOD AVE 6315 S DREXEL AVE 8335 E 63RD ST 6300 S GREENWOOD AVE 1154 E 63RD ST 6300 S GREENWOOD AVE 6239 S GREENWOOD AVE 6236 S KIMBARK AVE 6066 S STATE ST 6107 S STEWART AVE 5701 S INDIANA AVE 5624 S EMBRALD AVE 5845 S HALSTED ST 6255 S STATE ST 325 W 61ST ST 6145 S PRINCETON AVE 5801 S INDIANA AVE 6041 S EBERHART AVE 6048 S ST LAWRENCE AVE 6048 S ST LAWRENCE AVE 6048 S ST LAWRENCE AVE 6045 S CHAMPLAIN AVE 6159 S R HODES AVE 5930 S LAFAYETTE AVE 349 W 60TH PL 326 W 58TH ST 6130 S EVANS AVE 5525 S HALSTED ST 5751 S UNION AVE 5033 S ASHLAND AVE 4947 S HALSTED ST 742 W 50TH PL 5121 S ELIZABETH ST 1224 S ELIZABETH ST 1224 S ELIZABETH ST 1224 S SURBASH AVE 5538 S WABASH AVE 5538 S WABASH AVE 5538 S WABASH AVE 5526 S LAFLIN ST | Owned by City | | RS-3 B3-3 RM-5 RS-2 B3-2 RT-4 PD 723 B1-3 B3-3 PD 723 PD 723 RM-5 RM-5 RM-5 RM-5 RM-5 RS-3 RM-5 RS-3 RM-5 RM-5 RM-5 RM-5 RM-5 RS-3 RM-5 RS-3 RM-5 RM-5 RM-5 RM-5 RM-5 RM-5 RM-5 RM-5 | 20 NEW CITY 20 WOODLAWN 20 WASHINGTON PARK 20 ENGLEWOOD 20 ENGLEWOOD 20 ENGLEWOOD 20 ENGLEWOOD 20 WASHINGTON PARK 20 ENGLEWOOD 20 WASHINGTON PARK 20 ENGLEWOOD 20 WASHINGTON PARK 20 WOODLAWN 20 ENGLEWOOD 20 NEW CITY 20 WASHINGTON PARK 20 NEW CITY | Verified Verified Verified Unverified | 2/25/2000 - 10/28/1998 |
| 20-08-221-013-0000 20-15-422-027-0000 20-13-220-003-0000 20-23-102-008-0000 20-23-102-008-0000 20-23-104-003-0000 20-23-104-003-0000 20-23-104-003-0000 20-23-104-003-0000 20-23-104-003-0000 20-14-138-015-0000 20-14-138-015-0000 20-14-137-009-0000 20-14-1412-020-0000 20-16-141-004-0000 20-15-116-001-0000 20-15-116-001-0000 20-15-116-001-0000 20-15-122-033-0000 20-15-122-033-0000 20-15-122-033-0000 20-15-404-032-0000 20-15-404-032-0000 20-15-404-032-0000 20-15-404-032-0000 20-15-404-032-0000 20-15-414-026-0000 20-15-414-026-0000 20-15-414-026-0000 20-15-141-018-0000 20-15-141-018-0000 20-15-141-018-0000 20-15-141-018-0000 20-15-141-018-0000 20-15-141-018-0000 20-15-141-018-0000 20-15-141-018-0000 20-15-100-018-0000 20-08-307-011-0000 20-08-307-011-0000 20-08-307-013-0000 20-15-100-014-0000 20-15-100-018-0000 20-15-100-018-0000 20-15-100-018-0000 20-15-100-018-0000 20-15-100-018-0000 20-15-100-018-0000 20-15-100-018-0000 20-15-100-018-0000 20-15-100-018-0000 20-15-100-018-0000 20-15-100-018-0000 20-15-100-018-0000 20-15-100-018-0000 20-15-100-018-0000 20-15-100-018-0000 20-15-100-018-0000 20-15-100-018-0000 20-15-100-018-0000 20-15-100-018-0000 20-15-100-018-0000 20-15-100-018-0000 20-15-100-018-0000 20-15-100-018-0000 20-15-100-018-0000 20-15-100-018-0000 20-15-100-018-0000 20-15-100-018-0000 20-15-100-018-0000 20-15-100-018-0000 20-15-100-018-0000 20-15-100-018-0000 20-15-100-018-0000 | 825 W 50TH PL 700 E 63RD ST 1403 E 65TH PL 6447 S KIMBARK AVE 6441 S COTTAGE GROVE AVE 6328 S GREENWOOD AVE 6328 S GREENWOOD AVE 6328 S GREENWOOD AVE 6328 S GREENWOOD AVE 1531 S DREXEL AVE 835 E 63RD ST 6300 S GREENWOOD AVE 154 E 63RD ST 6239 S GREENWOOD AVE 154 E 63RD ST 6239 S GREENWOOD AVE 154 E 63RD ST 6239 S GREENWOOD AVE 6236 S KIMBARK AVE 6066 S STATE ST 6107 S STEWART AVE 5701 S INDIANA AVE 5624 S EMRABLO AVE 5845 S HALSTED ST 6255 S STATE ST 325 W 61ST ST 6145 S PRINCETON AVE 5801 S INDIANA AVE 6041 S EBERHART AVE 6048 S ST LAWRENCE AVE 6048 S C LAWRENCE AVE 6048 S C LAWRENCE AVE 6048 S ST LAWRENCE AVE 6048 S ST LAWRENCE AVE 6048 S C LAWRENCE AVE 6048 S ST LAWRENCE AVE 6049 W 607H PL 326 W 58TH ST 6130 S EVANS AVE 5252 S HALSTED ST 7751 S UNION AVE 5003 S ASHLAND AVE 6049 S FIT PL 5121 S ELIZABETH ST 1224 W 507H PL 5121 S ELIZABETH ST 1224 E SIZABETH ST 1253 S EUZABETH ST 5123 S EUZABETH ST 5124 S EUZABETH ST 5125 S WABASH AVE 5538 S WABASH AVE 5538 S WABASH AVE 5538 S WABASH AVE | Owned by City | | RS-3 B3-3 RM-5 RS-2 B3-2 RT-4 PD 723 B1-3 B3-3 PD 723 RM-5 C1-2 RS-3 RM-5 C1-2 RS-3 RM-5 B3-3 RM-5 B3-3 RM-5 B3-3 RM-5 B3-3 RM-5 B3-3 RM-5 B3-3 RM-5 B3-3 RM-5 B3-3 RM-5 B3-3 RM-5 B3-3 RM-5 B3-3 RM-5 B3-3 RM-5 B3-3 RM-5 B3-3 RM-5 B3-3 RM-5 B3-3 RM-5 B3-3 RM-5 RM-5 RM-5 RM-5 B3-3 RM-5 B3-3 RM-5 B3-3 RM-5 B3-3 RM-5 B3-3 RM-5 B3-3 RM-5 B3-3 RM-5 B3-3 RM-5 B3-3 RM-5 RM-5 RM-5 RM-5 RM-5 RM-5 RM-5 RM-5 | 20 NEW CITY 20 WOODLAWN 20 WASHINGTON PARK 20 ENGLEWOOD 20 ENGLEWOOD 20 ENGLEWOOD 20 ENGLEWOOD 20 ENGLEWOOD 20 ENGLEWOOD 20 WASHINGTON PARK 20 WOODLAWN 20 ENGLEWOOD 2 | Verified Verified Verified Unverified | 2/25/2000 - 10/28/1998 |
| 20-08-221-013-0000 20-15-422-027-0000 20-15-422-027-0000 20-23-212-016-0000 20-23-102-008-0000 20-23-102-008-0000 20-23-108-014-0000 20-23-104-003-0000 20-23-104-003-0000 20-23-104-003-0000 20-23-104-003-0000 20-13-104-038-0000 20-14-317-009-0000 20-14-412-020-0000 20-16-415-004-0000 20-16-415-004-0000 20-16-116-0059-0000 20-16-120-009-0000 20-16-120-009-0000 20-16-120-009-0000 20-16-418-004-0000 20-16-418-004-0000 20-16-418-004-0000 20-15-404-032-0000 20-15-404-032-0000 20-15-404-032-0000 20-15-411-018-0000 20-16-405-046-0000 20-16-405-046-0000 20-16-405-046-0000 20-16-140-02-0000 20-16-140-02-0000 20-16-114-021-0000 20-16-114-021-0000 20-16-114-021-0000 20-08-307-011-0000 20-08-307-011-0000 20-08-307-011-0000 20-08-307-011-0000 20-08-307-011-0000 20-08-307-011-0000 20-08-307-011-0000 20-08-307-011-0000 20-08-307-011-0000 20-08-307-011-0000 20-08-309-041-0000 20-08-309-041-0000 20-08-309-041-0000 20-08-309-041-0000 20-08-309-041-0000 20-08-309-041-0000 20-08-309-041-0000 20-08-309-041-0000 20-08-309-041-0000 20-08-309-041-0000 | 825 W 50TH PL 700 E 63RD ST 1403 E 65TH PL 6447 S KIMBARK AVE 6441 S COTTAGE GROVE AVE 6328 S GREENWOOD AVE 6328 S GREENWOOD AVE 6328 S GREENWOOD AVE 6315 S DREXEL AVE 8335 E 63RD ST 6300 S GREENWOOD AVE 1154 E 63RD ST 6300 S GREENWOOD AVE 6236 S KIMBARK AVE 6066 S STATE ST 6301 S STEWART AVE 5701 S INDIANA AVE 5624 S EMERALD AVE 5845 S HALSTED ST 6255 S STATE ST 325 W 61ST ST 6415 S PRINCETON AVE 5801 S INDIANA AVE 6041 S EBERHART AVE 6048 S ST LAWRENCE AVE 6049 S S LAWRENCE AVE 6049 S S LAWRENCE AVE 6049 S ST LAWRENCE AVE 6049 S S LAWRENCE AVE 6049 S ST LAWRENCE AVE 6049 S S LAWRENCE AVE 6049 S ST LAWRENCE AVE 6049 S ST LAWRENCE AVE | Owned by City | | RS-3 B3-3 RM-5 RS-2 B3-2 RT-4 PD 723 B1-3 B3-3 PD 723 PD 723 RM-5 RM-5 RM-5 RM-5 RM-5 RM-5 RM-5 RM-5 | 20 NEW CITY 20 WOODLAWN 20 WASHINGTON PARK 20 ENGLEWOOD 20 WASHINGTON PARK 20 ENGLEWOOD 20 ENGLEWOOD 20 ENGLEWOOD 20 WASHINGTON PARK 20 ENGLEWOOD 20 WOODLAWN 20 WOODLAWN 20 WOODLAWN 20 WOODLAWN 20 FORGLEWOOD 20 ENGLEWOOD 20 ENGL | Verified Verified Verified Unverified | 2/25/2000 - 10/28/1998 |
| 20-08-221-013-0000 20-15-422-027-0000 20-23-212-016-0000 20-23-102-008-0000 20-23-102-008-0000 20-23-104-003-0000 20-23-108-014-0000 20-23-104-003-0000 20-23-104-003-0000 20-23-106-038-0000 20-13-10-039-0000 20-14-117-009-0000 20-14-412-020-0000 20-16-415-004-0000 20-15-116-001-0000 20-15-116-001-0000 20-15-116-001-0000 20-15-12-025-0000 20-16-120-009-0000 20-15-312-025-0000 20-16-418-004-0000 20-15-120-031-0000 20-15-1404-032-0000 20-15-404-032-0000 20-15-404-032-0000 20-15-414-026-0000 20-15-414-026-0000 20-15-414-026-0000 20-16-418-004-0000 20-16-114-021-0000 20-16-114-021-0000 20-16-114-021-0000 20-16-114-021-0000 20-16-114-021-0000 20-16-114-021-0000 20-16-114-021-0000 20-16-114-021-0000 20-09-111-007-0000 20-08-307-011-0000 20-08-307-011-0000 20-08-307-011-0000 20-08-307-011-0000 20-08-307-011-0000 20-08-307-011-0000 20-08-307-011-0000 20-08-307-011-0000 20-08-307-011-0000 20-08-307-011-0000 20-08-307-011-0000 20-08-307-011-0000 20-08-309-011-0000 20-08-309-0010 20-08-309-0000 20-08-309-0000 20-08-309-0000 20-08-309-0000 20-08-309-0000 20-08-309-0000 20-08-309-0000 20-08-419-00000 20-08-419-000000 20-08-419-000000 20-08-419-00000000 | 825 W 50TH PL 700 E 63RD ST 1403 E 65TH PL 6447 S KIMBARK AVE 6441 S COTTAGE GROVE AVE 6328 S GREENWOOD AVE 6328 S GREENWOOD AVE 6328 S GREENWOOD AVE 6328 S GREENWOOD AVE 1531 S DREXEL AVE 835 E 63RD ST 6300 S GREENWOOD AVE 154 E 63RD ST 6239 S GREENWOOD AVE 154 E 63RD ST 6239 S GREENWOOD AVE 154 E 63RD ST 6239 S GREENWOOD AVE 6236 S KIMBARK AVE 6066 S STATE ST 6107 S STEWART AVE 5701 S INDIANA AVE 5624 S EMRAELD AVE 5845 S HALSTED ST 6255 S STATE ST 325 W 61ST ST 6145 S PRINCETON AVE 5801 S INDIANA AVE 6041 S EBERHART AVE 6048 S ST LAWRENCE AVE 6041 S EBERHART AVE 6041 S EBERHART AVE 6048 S ST LAWRENCE AVE 6045 S CHAMPLAIN AVE 6159 S RHODES AVE 5930 S LAFAVETTE AVE 349 W 60TH PL 326 W 58TH ST 6130 S EVANS AVE 5525 S HALSTED ST 5751 S UNION AVE 5003 S ASHLAND AVE 4047 S HALSTED ST 742 W 50TH PL 5121 S ELIZABETH ST 1224 W 52TH PL 5121 S ELIZABETH ST 1224 W 50TH PL 5121 S ELIZABETH ST 5123 S ELIZABETH ST 5123 S ELIZABETH ST 5124 S WABASH AVE 5538 S WABASH AVE 5546 S LAFLIN ST 5550 S LAFLIN ST 5531 S MORGAN ST 919 W 53RD ST | Owned by City | | RS-3 B3-3 RM-5 RS-2 B3-2 RT-4 PD 723 B1-3 RM-5 RM-5 RM-5 RM-5 RM-5 RM-5 RM-5 RM-5 | 20 NEW CITY 20 WOODLAWN 20 WASHINGTON PARK 20 ENGLEWOOD 20 WASHINGTON PARK 20 ENGLEWOOD 20 ENGLEWOOD 20 ENGLEWOOD 20 WASHINGTON PARK 20 ENGLEWOOD 20 WASHINGTON PARK 20 WOODLAWN 20 ENGLEWOOD 20 WOODLAWN 20 ENGLEWOOD 20 ENGLEWOOD 20 ENGLEWOOD 20 ENGLEWOOD 20 NEW CITY | Verified Verified Verified Unverified | 2/25/2000 - 10/28/1998 |
| 20-08-221-013-0000 20-15-422-027-0000 20-13-212-016-0000 20-23-102-008-0000 20-23-102-008-0000 20-23-104-004-0000 20-23-108-014-0000 20-23-104-038-0000 20-23-104-038-0000 20-23-106-038-0000 20-13-106-038-0000 20-14-117-009-0000 20-14-117-009-0000 20-16-415-004-0000 20-16-415-004-0000 20-16-110-009-0000 20-16-120-009-0000 20-16-120-009-0000 20-16-120-009-0000 20-16-120-009-0000 20-16-120-009-0000 20-16-120-009-0000 20-16-1418-004-0000 20-16-1418-004-0000 20-16-405-046-0000 20-16-405-046-0000 20-16-405-046-0000 20-16-409-004-0000 20-16-409-004-0000 20-16-114-021-0000 20-16-114-021-0000 20-16-114-021-0000 20-16-114-031-0000 20-16-114-031-0000 20-16-114-031-0000 20-16-114-031-0000 20-16-114-031-0000 20-16-114-031-0000 20-16-310-031-0000 20-16-310-031-0000 20-08-307-031-00000 20-08-307-031-00000 20-08-307-031-00000 20-08-307-031-00000 20-08-307-031-00000 20-08-307-031-00000 20-08-307-031-00000 20-08-307-031-00000 20-08-309-039-00000 20-08-309-039-00000 20-08-309-039-00000 20-08-309-039-00000 20-08-309-041-00000 20-08-128-014-00000 20-08-128-014-00000 20-08-128-014-00000 20-08-128-014-00000 20-08-128-014-00000 20-08-128-014-00000 20-08-128-014-00000 20-08-128-014-00000 | 825 W 50TH PL 700 E 63RD ST 1403 E 65TH PL 6447 S KIMBARK AVE 6441 S COTTAGE GROVE AVE 6328 S GREENWOOD AVE 6328 S GREENWOOD AVE 6328 S GREENWOOD AVE 6328 S GREENWOOD AVE 6315 S DREXEL AVE 8335 E 63RD ST 6300 S GREENWOOD AVE 1154 E 63RD ST 6300 S GREENWOOD AVE 1154 E 63RD ST 6239 S GREENWOOD AVE 6236 S KIMBARK AVE 6066 S STATE ST 6107 S STEWART AVE 5701 S INDIANA AVE 5624 S EMBRALD AVE 5845 S HALSTED ST 6255 S STATE ST 325 W 61ST ST 6145 S PRINCETON AVE 5801 S INDIANA AVE 6048 S ST LAWRENCE AVE 6048 S ST LAWRENCE AVE 6041 S EBERHART AVE 6048 S ST LAWRENCE AVE 6045 S CHAMPLAIN AVE 6159 S RHODES AVE 5930 S LAFAVETTE AVE 349 W 60TH PL 326 W 58TH ST 6130 S EVANS AVE 5525 S HALSTED ST 742 W 50TH PL 5121 S ELIZABETH ST 1204 W 52ND ST 5520 S WABASH AVE 5538 S LOOMIS BLVD | Owned by City | | RS-3 B3-3 RM-5 RS-2 B3-2 RT-4 PD 723 B1-3 PD 723 PD 723 RM-5 RM-5 RM-5 RM-5 RM-5 RM-5 RM-5 RM-5 | 20 NEW CITY 20 WOODLAWN 20 WASHINGTON PARK 20 ENGLEWOOD 20 WASHINGTON PARK 20 WOODLAWN 20 ENGLEWOOD 20 NEW CITY 2 | Verified Verified Verified Verified Unverified | 2/25/2000 - 10/28/1998 |
| 20-08-221-013-0000 20-15-422-027-0000 20-13-220-003-0000 20-23-102-008-0000 20-23-102-008-0000 20-23-106-043-0000 20-23-104-003-0000 20-23-104-003-0000 20-23-104-039-0000 20-23-106-038-0000 20-14-318-015-0000 20-14-318-015-0000 20-14-318-015-0000 20-14-317-009-0000 20-16-415-004-0000 20-15-116-001-0000 20-15-116-001-0000 20-15-116-001-0000 20-15-312-025-0000 20-16-120-009-0000 20-15-122-033-0000 20-15-404-0020 20-15-404-0000 20-15-404-0000 20-15-404-0000 20-15-404-0000 20-15-404-0000 20-15-404-0000 20-15-405-0000 20-15-405-0000 20-15-414-025-0000 20-15-1414-025-0000 20-15-1414-025-0000 20-15-1414-025-0000 20-15-1415-00000 20-15-1416-00000 20-15-1416-00000 20-15-1416-00000 20-15-1416-00000 20-15-140-00000 20-15-100-0018-00000 20-15-100-0018-00000 20-15-100-0018-00000 20-08-307-011-00000 20-08-307-011-00000 20-08-307-011-00000 20-08-307-038-0000 20-08-309-0010-0000 20-08-309-0010-00000 20-08-309-0010-00000 20-08-309-0010-00000 20-08-309-00000 20-08-309-0000 20-08-309-00000 20-08-419-00000 20-08-419-00000 20-08-419-00000 20-08-419-00000 20-08-128-016-00000 20-08-128-016-00000 20-08-128-016-00000 20-08-128-016-00000 20-08-128-016-00000 20-08-128-016-00000 20-08-128-016-00000 20-08-128-016-00000 20-08-128-016-00000 20-08-128-016-00000 20-08-128-016-00000 20-08-128-016-00000 20-08-128-016-00000 | 825 W 50TH PL 700 E 63RD ST 1403 E 65TH PL 6447 S KIMBARK AVE 6441 S COTTAGE GROVE AVE 6328 S GREENWOOD AVE 6328 S GREENWOOD AVE 6328 S GREENWOOD AVE 6328 S GREENWOOD AVE 6315 S DREXEL AVE 8335 E 63RD ST 6300 S GREENWOOD AVE 1154 E 63RD ST 6300 S GREENWOOD AVE 6236 S GREENWOOD AVE 6236 S KIMBARK AVE 6066 S STATE ST 6107 S STEWART AVE 5701 S INDIANA AVE 5624 S EMERALD AVE 5845 S HALSTED ST 6255 S STATE ST 325 W 61ST ST 6145 S PRINCETON AVE 5801 S INDIANA AVE 6048 S ST LAWRENCE AVE 6041 S EBERHART AVE 6048 S ST LAWRENCE AVE 6045 S CHAMPLAIN AVE 5390 S LAFAYETTE AVE 349 W 60TH PL 326 W 58TH ST 6130 S EVANS AVE 5525 S HALSTED ST 5751 S UNION AVE 5003 S ASHLAND AVE 4947 S HALSTED ST 1224 W 50TH PL 5121 S ELIZABETH ST 5123 S ELIZABETH ST 5123 S ELIZABETH ST 5123 S ELIZABETH ST 5123 S LIZABETH ST 5123 S ELIZABETH ST 5123 S LAFANS AVE 5528 S WABASH AVE 5528 S WABASH AVE 5528 S LAFLIN ST 5311 S MORGAN ST 919 W 53RD ST 5039 S LOOMIS BLVD 5030 S LAFASTED ST | Owned by City | | RS-3 B3-3 RM-5 RS-2 B3-2 RT-4 PD 723 B1-3 B1-3 B3-3 PD 723 RM-5 C1-2 RS-3 RM-5 C1-2 C1-2 RS-3 RM-5 B2-1 RM-5 RM-5 B2-1 RM-5 RS-3 RM-5 B2-1 RM-5 B3-2 C1-2 RS-3 RM-5 RS-3 RS-3 RM-5 RS-3 RS-3 RS-3 RS-3 RT-4 RT-4 RT-4 RT-4 RT-4 RT-4 RT-4 RT-4 | 20 NEW CITY 20 WOODLAWN 20 WASHINGTON PARK 20 ENGLEWOOD 20 WASHINGTON PARK 20 ENGLEWOOD 20 ENGLEWOOD 20 ENGLEWOOD 20 ENGLEWOOD 20 WASHINGTON PARK 20 ENGLEWOOD 20 WOODLAWN 20 WOODLAWN 20 WOODLAWN 20 WOODLAWN 20 WOODLAWN 20 WOODLAWN 20 ENGLEWOOD 20 ENGLEWO | Verified Verified Verified Unverified | 2/25/2000 - 10/28/1998 |
| 20-08-221-013-0000 20-15-422-027-0000 20-13-212-016-0000 20-23-102-008-0000 20-23-102-008-0000 20-23-104-004-0000 20-23-108-014-0000 20-23-104-038-0000 20-23-104-038-0000 20-23-106-038-0000 20-13-106-038-0000 20-14-117-009-0000 20-14-117-009-0000 20-16-415-004-0000 20-16-415-004-0000 20-16-110-009-0000 20-16-120-009-0000 20-16-120-009-0000 20-16-120-009-0000 20-16-120-009-0000 20-16-120-009-0000 20-16-120-009-0000 20-16-1418-004-0000 20-16-1418-004-0000 20-16-405-046-0000 20-16-405-046-0000 20-16-405-046-0000 20-16-409-004-0000 20-16-409-004-0000 20-16-114-021-0000 20-16-114-021-0000 20-16-114-021-0000 20-16-114-031-0000 20-16-114-031-0000 20-16-114-031-0000 20-16-114-031-0000 20-16-114-031-0000 20-16-114-031-0000 20-16-310-031-0000 20-16-310-031-0000 20-08-307-031-00000 20-08-307-031-00000 20-08-307-031-00000 20-08-307-031-00000 20-08-307-031-00000 20-08-307-031-00000 20-08-307-031-00000 20-08-307-031-00000 20-08-309-039-00000 20-08-309-039-00000 20-08-309-039-00000 20-08-309-039-00000 20-08-309-041-00000 20-08-128-014-00000 20-08-128-014-00000 20-08-128-014-00000 20-08-128-014-00000 20-08-128-014-00000 20-08-128-014-00000 20-08-128-014-00000 20-08-128-014-00000 | 825 W 50TH PL 700 E 63RD ST 1403 E 65TH PL 6447 S KIMBARK AVE 6441 S COTTAGE GROVE AVE 6328 S GREENWOOD AVE 6328 S GREENWOOD AVE 6328 S GREENWOOD AVE 6328 S GREENWOOD AVE 6315 S DREXEL AVE 8335 E 63RD ST 6300 S GREENWOOD AVE 1154 E 63RD ST 6300 S GREENWOOD AVE 1154 E 63RD ST 6239 S GREENWOOD AVE 6236 S KIMBARK AVE 6066 S STATE ST 6107 S STEWART AVE 5701 S INDIANA AVE 5624 S EMBRALD AVE 5845 S HALSTED ST 6255 S STATE ST 325 W 61ST ST 6145 S PRINCETON AVE 5801 S INDIANA AVE 6048 S ST LAWRENCE AVE 6048 S ST LAWRENCE AVE 6041 S EBERHART AVE 6048 S ST LAWRENCE AVE 6045 S CHAMPLAIN AVE 6159 S RHODES AVE 5930 S LAFAVETTE AVE 349 W 60TH PL 326 W 58TH ST 6130 S EVANS AVE 5525 S HALSTED ST 742 W 50TH PL 5121 S ELIZABETH ST 1204 W 52ND ST 5520 S WABASH AVE 5538 S LOOMIS BLVD | Owned by City | | RS-3 B3-3 RM-5 RS-2 B3-2 RT-4 PD 723 B1-3 PD 723 PD 723 RM-5 RM-5 RM-5 RM-5 RM-5 RM-5 RM-5 RM-5 | 20 NEW CITY 20 WOODLAWN 20 WASHINGTON PARK 20 ENGLEWOOD 20 WASHINGTON PARK 20 WOODLAWN 20 ENGLEWOOD 20 NEW CITY 2 | Verified Verified Verified Verified Unverified | 2/25/2000 - 10/28/1998 |

| 20-08-428-043-0000 20-15-107-018-0000 20-08-401-025-0000 | | | | | | | |
|---------------------------------------------------------------------------------------------------------------------------------------------------------------------------------------------------------------------------------------------------------------------------------------------------------------------------------------------------------------------------------------------------------------------------------------------------------------------------------------------------------------------------------------------------------------------------------------------------------------------------------------------------------------------------------------------------------------------------------------------------------------------------------------------------------------------------------------------------------------------------------------------------------------------------------------------------------------------------------------------------------------------------------------------------------------------------------------------------------------------------------------------------------------------------------------------------------------------------------------------------------------------------------------------------------------------------|------------------------------------------------------------------------------------------------------------------------------------------------------------------------------------------------------------------------------------------------------------------------------------------------------------------------------------------------------------------------------------------------------------------------------------------------------------------------------------------------------------------------------------------------------------------------------------------------------------------------------------------------------------------------------------------------------------------------------------------------------------------------------------------------------------------------------------------------------------------------------------------------------------------------------------------------------------------------------------------------------------------------------------------------------------------|---------------------------------------------------------------------------------------------------------------------------------------------------------------------------------------------------------------------------------------------------------------------------------------------------------------------------------------------------------------------------------------------------------------------------------------------------------------------------------------------------------------------------------------------------------------------------------------------------------------------------------------------------------------------------------------------------------------------------------------------------------------------------------------------------------------------------------------------------------------------------------------------------------------------------------------------------------------------------------------------------------------------------------------------------------------------------------------------------------------------------------------------------------------------------------------------|----------------------------|------------------------------------------------------------------------------------------------------------------------------------------------------------------------|--------------------------------------------------------------------------------------------------------------------------------------------------------------------------------------------------------------------------------------------------------------------------------------------------------------------------------------------------------------------------------------------------------------------------------------------------------------------------------------------------------------------------------------------------------------------------------------------------------------------------------------------------------------------------------------------------------------------------------------------------------------------------------------------------------------------------------------------------------------------------------------------------------------------------------------------------------------------------------------------------------------------------------------------------------------------------------------------------------------------------------------------------------------------------------------------------------------------------------------------------------------------------------------------------------------------------------------------------------------------------------------------------------------------------------------------------------------------------------------------------------------------------------------------------------------------------------------------------------------------------------------------------------------------------------------------------------------------------------------------------------------------------------------------------------------------------------------------------------------------------------------------------------------------------------------------------------------------------------------------------------------------------------------------------------------------------------------------------------------------------------|--------------------------------------------------------------------------------------------------------------------------------------------------------------------------------------------------------------------------------------------------------------------------------------------------------------------------------------------------------------------------------------------------------------------------------------------------------------------------------------------------------------------------------------------------------------------------------------------------------------------------------------------------------------------------------------------------------------------------------------------------------------------------------------------------------------------------------------------------------------------------------------------------------------------------------------------------------------------------------------------------------------------------------------------------------------------------------------------------------------------------------------------------------------------------------------------------------------------------------------------------------------------------------------------------------------------------------------------------------------------------------------------------------------------------------------------------------------------------------------------------------------------------------------------------------------------------------------------------------------------------------------------------------------------------------------------------------------------------------------------------------------------------------------------------------------------------------------------------------------------------------------------------------------------------------------------------------------------------------------------------------------------------------------------------------------------------------------------------------------------------------------------------------------------------------------------------------------------------------------------------------------------------------------------------------------------------------------------------------------------------------------------------------------------------------------------------------------------------------|-------------------------------------------------------------------------|
| | 5410 S HALSTED ST | Owned by City | - | B3-2 | 20 NEW CITY | Unverified | - |
| | 5602 S WABASH AVE | Owned by City | - | RT-4 | 20 WASHINGTON PARK | Unverified | - |
| | 5100 S ABERDEEN ST | Owned by City | - | B3-2 | 20 NEW CITY | Unverified | - |
| 20-08-216-001-0000 20-08-402-019-0000 | 5001 S ABERDEEN ST 5149 S ABERDEEN ST | Owned by City | - | RS-3 RS-3 | 20 NEW CITY 20 NEW CITY | Unverified Unverified | - |
| | | Owned by City | - | RS-3 | | | - |
| 20-08-402-038-0000 20-08-404-015-0000 | 5140 S CARPENTER ST 923 W 51ST ST | Owned by City Owned by City | - | RT-4 | 20 NEW CITY 20 NEW CITY | Unverified Unverified | - |
| 20-08-304-018-0000 | 5145 S LOOMIS BLVD | Owned by City | _ | RT-4 | 20 NEW CITY | Unverified | _ |
| 20-08-409-008-0000 | 5219 S MAY ST | Owned by City | | RS-3 | 20 NEW CITY | Unverified | _ |
| 20-09-316-029-0000 | 5320 S EMERALD AVE | Owned by City | - | RS-3 | 20 NEW CITY | Unverified | - |
| 20-09-317-028-0000 | 5312 S UNION AVE | Owned by City | - | RS-3 | 20 NEW CITY | Unverified | - |
| 20-09-324-007-0000 | 749 W 54TH ST | Owned by City | - | B1-2 | 20 NEW CITY | Unverified | - |
| 20-15-304-020-0000 | 314 E 60TH ST | Owned by City | - | RM-5 | 20 WASHINGTON PARK | Unverified | - |
| 20-09-300-013-0000 | 5133 S HALSTED ST | Owned by City | - | C1-2 | 20 NEW CITY | Unverified | - |
| 20-09-300-017-0000 | 5145 S HALSTED ST | Owned by City | - | C1-2 | 20 NEW CITY | Unverified | - |
| 20-22-207-011-0000 | 6331 S EVANS AVE | Owned by City | - | RT-4 | 20 WOODLAWN | Unverified | - |
| 20-21-204-032-0000 | 6212 S STEWART AVE | Owned by City | - | RS-3 | 20 ENGLEWOOD | Unverified | - |
| 20-22-214-015-0000 | 6447 S LANGLEY AVE | Owned by City | - | RT-4 | 20 WOODLAWN | Unverified | - |
| 20-22-215-025-0000 | 6440 S COTTAGE GROVE AVE | Owned by City | - | B3-3 RT-4 | 20 WOODLAWN | Unverified | - |
| 20-22-226-021-0000 20-21-113-032-0000 | 6614 S RHODES AVE 6442 S EGGLESTON AVE | Owned by City Owned by City | - | RT-4 | 20 WOODLAWN 20 ENGLEWOOD | Unverified Unverified | - |
| 20-21-113-032-0000 | 6433 S NORMAL BLVD | Owned by City | - | RT-4 | 20 ENGLEWOOD 20 ENGLEWOOD | Unverified | |
| 20-16-115-027-0000 | 5746 S WALLACE ST | Owned by City | _ | M1-2 | 20 ENGLEWOOD | Unverified | _ |
| 20-14-316-030-0000 | 6206 S GREENWOOD AVE | Owned by City | - | RM-5 | 20 WOODLAWN | Unverified | - |
| 20-16-420-004-0000 | 6213 S PRINCETON AVE | Owned by City | - | RS-3 | 20 ENGLEWOOD | Verified | 8/18/2010 - |
| 20-16-300-058-0000 | 701 W 59TH ST | Owned by City | - | RS-3 | 20 ENGLEWOOD | Unverified | - |
| 20-16-302-036-0000 | 5919 S LOWE AVE | Owned by City | - | M1-2 | 20 ENGLEWOOD | Unverified | - |
| 20-16-303-022-0000 | 555 W 59TH ST | Owned by City | - | M1-2 | 20 ENGLEWOOD | Unverified | - |
| 20-16-313-004-0000 | 547 W 60TH PL | Owned by City | - | RS-3 | 20 ENGLEWOOD | Unverified | - |
| 20-16-314-005-0000 | 443 W 60TH PL | Owned by City | - | RS-3 | 20 ENGLEWOOD | Verified | 2/18/1997 - |
| 20-16-302-025-0000 | 612 W 60TH ST | Owned by City | - | RS-3 | 20 ENGLEWOOD | Unverified | - |
| 20-16-304-022-0000 | 512 W 60TH ST | Owned by City | - | RS-3 | 20 ENGLEWOOD | Unverified | - |
| 20-16-302-013-0000 | 5936 S WALLACE ST | Owned by City | - | M1-2 | 20 ENGLEWOOD | Unverified | |
| 20-15-120-005-0000 | 5819 S WABASH AVE | Owned by City | - | RT-4 | 20 WASHINGTON PARK | Verified | 9/28/2012 - |
| 20-21-113-013-0000 | 6441 S NORMAL BLVD 6552 S HALSTED ST | Owned by City | - | RT-4 | 20 ENGLEWOOD | Verified Unverified | 9/13/2012 - |
| 20-20-223-032-0000 20-21-122-007-0000 | 431 W 65TH PL | Owned by City Owned by City | - | B3-2 RT-4 | 20 ENGLEWOOD 20 ENGLEWOOD | Unverified | - |
| 20-21-122-007-0000 | 524 W 65TH PL | Owned by City | | RT-4 | 20 ENGLEWOOD 20 ENGLEWOOD | Unverified | |
| 20-21-119-026-0000 | 512 W 65TH PL | Owned by City | _ | RT-4 | 20 ENGLEWOOD | Unverified | |
| 20-21-121-005-0000 | 427 W 65TH ST | Owned by City | _ | RT-4 | 20 ENGLEWOOD | Unverified | _ |
| 20-21-114-017-0000 | 6449 S EGGLESTON AVE | Owned by City | - | RT-4 | 20 ENGLEWOOD | Unverified | - |
| 20-21-105-031-0000 | 6330 S NORMAL BLVD | Owned by City | - | RT-4 | 20 ENGLEWOOD | Unverified | - |
| 20-16-322-011-0000 | 517 W 62ND ST | Owned by City | - | RS-3 | 20 ENGLEWOOD | Unverified | - |
| 20-16-317-029-0000 | 6102 S STEWART AVE | Owned by City | - | RS-3 | 20 ENGLEWOOD | Unverified | - |
| 20-07-230-038-0000 | 5048 S ASHLAND AVE | Owned by City | - | B3-2 | 20 NEW CITY | Unverified | - |
| 20-21-204-028-0000 | 6204 S STEWART AVE | Owned by City | - | RS-3 | 20 ENGLEWOOD | Partially Verified | 3/24/1982 - |
| 20-08-128-003-0000 | 5005 S LOOMIS BLVD | Owned by City | - | RS-3 | 20 NEW CITY | Verified | 11/26/1996 - |
| 20-23-104-032-0000 | 6451 S DREXEL AVE | Owned by City | - | RT-4 | 20 WOODLAWN | Verified | 9/22/1980 - |
| 20-21-206-013-0000 | 220 W 65TH ST | Owned by City | - | RM-5 | 20 ENGLEWOOD | Verified | 5/21/1975 - |
| 20-23-110-018-0000 | 6427 S UNIVERSITY AVE | Owned by City | - | RT-4 | 20 WOODLAWN | Verified | 5/26/1977 - |
| 20-23-212-024-0000 | 6543 S KIMBARK AVE | Owned by City | - | RS-2 | 20 WOODLAWN | Partially Verified | - |
| 20-23-104-017-0000 20-23-101-012-0000 | 6359 S DREXEL AVE | Owned by City Owned by City | - | RT-4 RM-5 | 20 WOODLAWN 20 WOODLAWN | Partially Verified | - |
| | 851 E 63RD PL | | - | RS-3 | | Partially Verified | - |
| 20-16-302-029-0000 20-16-311-009-0000 | 608 W 60TH ST 515 W 60TH ST | Owned by City Owned by City | - | RS-3 | 20 ENGLEWOOD 20 ENGLEWOOD | Partially Verified Partially Verified | |
| 20-23-204-004-0000 | 6450 S BLACKSTONE AVE | Owned by City | - | PD 894 | 20 WOODLAWN | Verified | 10/22/1979 - |
| 20-23-204-002-0000 | 6400 S BLACKSTONE AVE | Owned by City | _ | PD 894 | 20 WOODLAWN | Verified | 10/22/1979 - |
| 20-14-317-025-0000 | 1122 E 63RD ST | Owned by City | - | PD 723 | 20 WOODLAWN | Partially Verified | |
| 20-14-315-021-0000 | 6230 S ELLIS AVE | Owned by City | - | PD 1182 | 20 WOODLAWN | Partially Verified | - |
| 20-22-405-024-0000 | 6710 S EVANS AVE | Owned by City | - | RS-3 | 20 WOODLAWN | Unverified | |
| | | | | | | | - |
| 20-21-120-008-0000 | 6549 S PARNELL AVE | Owned by City | - | RT-4 | 20 ENGLEWOOD | Partially Verified | |
| 20-21-120-008-0000 20-21-122-019-0000 | 6549 S PARNELL AVE 6558 S STEWART AVE | Owned by City Owned by City | - | RT-4 RT-4 | 20 ENGLEWOOD | | |
| 20-21-120-008-0000 20-21-122-019-0000 20-16-414-039-0000 | 6558 S STEWART AVE 6066 S STATE ST | Owned by City Owned by City | - | RT-4 C1-2 | 20 ENGLEWOOD 20 WASHINGTON PARK | Partially Verified Partially Verified Verified | - - - - 3/2/1981 - |
| 20-21-120-008-0000 20-21-122-019-0000 20-16-414-039-0000 20-21-114-041-0000 | 6558 S STEWART AVE 6066 S STATE ST 420 W 65TH ST | Owned by City Owned by City Owned by City | - | RT-4 C1-2 RT-4 | 20 ENGLEWOOD 20 WASHINGTON PARK 20 ENGLEWOOD | Partially Verified Partially Verified Verified Partially Verified | |
| 20-21-120-008-0000 20-21-122-019-0000 20-16-414-039-0000 20-21-114-041-0000 20-21-113-002-0000 | 6558 S STEWART AVE 6066 S STATE ST 420 W 65TH ST 6359 S NORMAL BLVD | Owned by City Owned by City Owned by City Owned by City | - | RT-4 C1-2 RT-4 RT-4 | 20 ENGLEWOOD 20 WASHINGTON PARK 20 ENGLEWOOD 20 ENGLEWOOD | Partially Verified Partially Verified Verified Partially Verified Partially Verified | 3/2/1981 - |
| 20-21-120-008-0000 20-21-122-019-0000 20-16-414-039-0000 20-21-114-041-0000 20-21-113-002-0000 20-22-220-027-0000 | 6558 S STEWART AVE 6066 S STATE ST 420 W 65TH ST 6359 S NORMAL BLVD 6520 S CHAMPLAIN AVE | Owned by City Owned by City Owned by City Owned by City Owned by City | - - - - | RT-4 C1-2 RT-4 RT-4 RT-4 | 20 ENGLEWOOD 20 WASHINGTON PARK 20 ENGLEWOOD 20 ENGLEWOOD 20 WOODLAWN | Partially Verified Partially Verified Verified Partially Verified Partially Verified Unverified | 3/2/1981 |
| 20-21-120-008-0000 20-21-122-019-0000 20-16-414-039-0000 20-21-114-041-0000 20-21-113-002-0000 20-22-20-027-0000 20-15-401-011-0000 | 6558 S STEWART AVE 6066 S STATE ST 420 W 65TH ST 6359 S NORMAL BLVD 6520 S CHAMPLAIN AVE 6035 S DR MARTIN LUTHER KING JR DR | Owned by City Owned by City Owned by City Owned by City Owned by City Owned by City | - - - - - | RT-4 C1-2 RT-4 RT-4 RT-4 RM-5 | 20 ENGLEWOOD 20 WASHINGTON PARK 20 ENGLEWOOD 20 ENGLEWOOD 20 WOODLAWN 20 WOODLAWN | Partially Verified Partially Verified Verified Partially Verified Partially Verified Unverified Unverified | |
| 20-21-120-008-0000 20-21-122-019-0000 20-16-414-039-0000 20-21-114-041-0000 20-21-113-002-0000 20-22-220-027-0000 20-15-401-011-0000 20-16-317-030-0000 | 6558 S STEWART AVE 6066 S STATE ST 420 W 6571h ST 6359 S NORMAL BLVD 6520 S CHAMPLAIN AVE 6035 S DR MARTIN LUTHER KING JR DR 6104 S STEWART AVE | Owned by City Owned by City Owned by City Owned by City Owned by City Owned by City Owned by City | | RT-4 C1-2 RT-4 RT-4 RT-4 RM-5 RS-3 | 20 ENGLEWOOD 20 WASHINGTON PARK 20 ENGLEWOOD 20 ENGLEWOOD 20 WOODLAWN 20 WOODLAWN 20 ENGLEWOOD | Partially Verified Partially Verified Verified Partially Verified Partially Verified Unverified Unverified Partially Verified | - · · · · · · · · · · · · · · · · · · · |
| 20-21-120-008-0000 20-21-122-019-0000 20-21-124-019-0000 20-21-114-041-0000 20-21-139-002-0000 20-15-401-011-0000 20-16-317-030-0000 20-16-317-030-0000 | 6558 S STEWART AVE 6066 S STATE ST 420 W 65TH ST 6339 S NORMAL BLVD 6520 S CHAMPLAIN AVE 6035 S DR MARTIN LUTHER KING JR DR 6104 S STEWART AVE 6158 S INGLESIDE AVE | Owned by City | | RT-4 C1-2 RT-4 RT-4 RT-4 RM-5 RS-3 RM-5 | 20 ENGLEWOOD 20 WASHINGTON PARK 20 ENGLEWOOD 20 ENGLEWOOD 20 WOODLAWN 20 WOODLAWN 20 ENGLEWOOD 20 ENGLEWOOD 20 WOODLAWN | Partially Verified Partially Verified Verified Partially Verified Partially Verified Unverified Unverified Partially Verified Verified | |
| 20-21-120-008-0000 20-21-122-019-0000 20-16-414-039-0000 20-21-114-041-0000 20-21-113-002-0000 20-22-220-027-0000 20-15-401-011-0000 20-16-317-030-0000 | 6558 S STEWART AVE 6066 S STATE ST 420 W 6571h ST 6359 S NORMAL BLVD 6520 S CHAMPLAIN AVE 6035 S DR MARTIN LUTHER KING JR DR 6104 S STEWART AVE | Owned by City Owned by City Owned by City Owned by City Owned by City Owned by City Owned by City | | RT-4 C1-2 RT-4 RT-4 RT-4 RM-5 RS-3 | 20 ENGLEWOOD 20 WASHINGTON PARK 20 ENGLEWOOD 20 ENGLEWOOD 20 WOODLAWN 20 WOODLAWN 20 ENGLEWOOD | Partially Verified Partially Verified Verified Partially Verified Partially Verified Unverified Unverified Partially Verified | - · · · · · · · · · · · · · · · · · · · |
| 20-21-120-008-0000 20-21-122-019-0000 20-12-122-019-0000 20-12-114-041-0000 20-21-113-002-0000 20-12-20-027-0000 20-15-401-011-0000 20-16-317-030-0000 20-16-317-030-0000 20-08-417-032-0000 | 6558 S STEWART AVE 6066 S STATE ST 420 W 65TH ST 6359 S NORMAL BLVD 6520 S CHAMPLAIN AVE 6035 S DR MARTIN LUTHER KING JR DR 6104 S STEWART AVE 6168 S INGLESIDE AVE 5322 S CARPENTER ST | Owned by City | - | RT-4 C1-2 RT-4 RT-4 RT-4 RM-5 RS-3 RM-5 RS-3 | 20 ENGLEWOOD 20 WASHINGTON PARK 20 ENGLEWOOD 20 ENGLEWOOD 20 WOODLAWN 20 WOODLAWN 20 ENGLEWOOD 20 WOODLAWN 20 ENGLEWOOD 20 WOODLAWN 20 NEW CITY | Partially Verified Partially Verified Verified Partially Verified Partially Verified Unverified Partially Verified Verified Verified | |
| 20-21-120-008-0000 20-21-122-019-0000 20-21-124-019-0000 20-21-114-041-0000 20-21-113-002-0000 20-12-20-027-0000 20-15-401-011-0000 20-16-317-030-0000 20-14-308-037-0000 20-08-411-032-0000 20-08-411-016-0000 | 6558 S STEWART AVE 6066 S STATE ST 420 W 6571 ST 6359 S NORMAL BLVD 6520 S CHAMPLAIN AVE 6035 S DR MARTIN LUTHER KING JR DR 6104 S STEWART AVE 6158 S INGLESIDE AVE 5322 S CARPENTER ST 5231 S CARPENTER ST | Owned by City Owned by City | - - - | RT-4 C1-2 RT-4 RT-4 RT-4 RM-5 RS-3 RM-5 RS-3 RS-3 | 20 ENGLEWOOD 20 WASHINGTON PARK 20 ENGLEWOOD 20 ENGLEWOOD 20 WOODLAWN 20 WOODLAWN 20 ENGLEWOOD 20 WOODLAWN 20 ENGLEWOOD 20 WOODLAWN 20 NEW CITY 20 NEW CITY | Partially Verified Partially Verified Verified Partially Verified Partially Verified Unverified Unverified Partially Verified Verified Verified Verified | |
| 20-21-120-008-0000 20-21-122-019-0000 20-21-124-039-0000 20-21-114-041-0000 20-21-13-002-0000 20-15-401-011-0000 20-16-317-030-0000 20-16-308-037-0000 20-08-417-032-0000 20-08-411-016-0000 20-22-22-6018-0000 | 6558 S STEWART AVE 6066 S STATE ST 420 W 65TH ST 6359 S NORMAL BLVD 6520 S CHAMPLAIN AVE 6035 S DR MARTIN LUTHER KING JR DR 6104 S STEWART AVE 6158 S INGLESIDE AVE 5322 S CARPENTER ST 5221 S CARPENTER ST 6608 S RHODES AVE | Owned by City Owned by City | - - - | RT-4 C1-2 RT-4 RT-4 RT-4 RM-5 RS-3 RM-5 RS-3 RS-3 RT-4 | 20 ENGLEWOOD 20 WASHINGTON PARK 20 ENGLEWOOD 20 ENGLEWOOD 20 WOODLAWN 20 WOODLAWN 20 ENGLEWOOD 20 WOODLAWN 20 NEW CITY 20 NEW CITY 20 WOODLAWN | Partially Verified Partially Verified Verified Partially Verified Partially Verified Unverified Unverified Verified Verified Verified Verified Verified Unverified Unverified Unverified | 9/20/1976 - 5/28/2004 - 6/16/2004 - 3/31/1978 - |
| 20-21-120-008-0000 20-21-122-019-0000 20-21-124-039-0000 20-21-114-041-0000 20-21-113-002-0000 20-15-401-011-0000 20-16-317-030-0000 20-16-317-030-0000 20-08-417-032-0000 20-08-411-016-0000 20-22-226-018-0000 20-08-319-021-0000 20-23-220-011-0000 20-23-106-029-0000 | 6558 S STEWART AVE 6066 S STATE ST 420 W 65TH ST 6359 S NORMAL BLVD 6520 S CHAMPLAIN AVE 6035 S DR MARTIN LUTHER KING JR DR 6104 S STEWART AVE 6158 S INGLESIDE AVE 5322 S CARPENTER ST 5231 S CARPENTER ST 6608 S RHODES AVE 5408 S LOOMIS BLVD 1433 E 65TH PL 6431 S ELLIS AVE | Owned by City | - - - | RT-4 C1-2 RT-4 RT-4 RT-4 RM-5 RS-3 RM-5 RS-3 RS-3 RT-4 RT-4 RM-5 RT-4 | 20 ENGLEWOOD 20 WASHINGTON PARK 20 ENGLEWOOD 20 ENGLEWOOD 20 WOODLAWN 20 WOODLAWN 20 ENGLEWOOD 20 WOODLAWN 20 NEW CITY 20 NEW CITY 20 WOODLAWN 20 WOODLAWN 20 WOODLAWN | Partially Verified Partially Verified Verified Partially Verified Partially Verified Unverified Partially Verified Verified Verified Verified Verified Verified Verified Verified Verified Unverified Unverified Unverified Unverified | 9/20/1976 - 5/28/2004 - 6/16/2004 - 3/31/1978 - |
| 20-21-120-008-0000 20-21-122-019-0000 20-21-122-019-0000 20-21-114-041-0000 20-21-113-002-0000 20-22-220-027-0000 20-15-401-011-0000 20-16-317-030-0000 20-18-308-037-0000 20-08-417-032-0000 20-08-411-016-0000 20-28-226-018-0000 20-28-226-018-0000 20-28-319-021-0000 20-28-319-021-0000 20-28-319-031-0000 20-28-310-0000000 20-28-310-3007-0000 | 6558 S STEWART AVE 6066 S STATE ST 420 W 65TH ST 6359 S NORMAL BLVD 6520 S CHAMPLAIN AVE 6035 S DR MARTIN LUTHER KING JR DR 6104 S STEWART AVE 6158 S INGLESIDE AVE 5322 S CARPENTER ST 5231 S CARPENTER ST 5231 S CARPENTER ST 6608 S RHODES AVE 5408 S LOOMIS BLVD 1433 E 65TH PL 6431 S ELILS AVE 6419 S MARYLAND AVE | Owned by City | - - - - - - | RT-4 C1-2 RT-4 RT-4 RM-5 RS-3 RM-5 RS-3 RS-3 RT-4 RT-4 RM-5 RT-4 | 20 ENGLEWOOD 20 WASHINGTON PARK 20 ENGLEWOOD 20 ENGLEWOOD 20 WOODLAWN 20 ENGLEWOOD 20 WOODLAWN 20 ENGLEWOOD 20 WOODLAWN 20 NEW CITY 20 WOODLAWN 20 WOODLAWN 20 WOODLAWN | Partially Verified Partially Verified Verified Partially Verified Partially Verified Unverified Partially Verified Verified Verified Verified Verified Verified Unverified Unverified Unverified Unverified Unverified Unverified | 9/20/1976 - 5/28/2004 - 6/16/2004 - 3/31/1978 - |
| 20-21-120-008-0000 20-21-122-019-0000 20-12-122-019-0000 20-12-114-041-0000 20-21-113-002-0000 20-12-113-002-0000 20-15-401-011-0000 20-16-317-030-0000 20-14-308-037-0000 20-08-411-016-0000 20-22-226-018-0000 20-08-319-021-0000 20-23-106-029-0000 20-23-106-029-0000 20-23-109-002-0000 | 6558 S STEWART AVE 6066 S STATE ST 420 W 6571 ST 6359 S NORMAL BLVD 6520 S CHAMPLAIN AVE 6035 S DR MARTIN LUTHER KING JR DR 6104 S STEWART AVE 6158 S INGLESIDE AVE 5232 S CARPENTER ST 5231 S CARPENTER ST 6608 S RHODES AVE 5408 S LOOMIS BLVD 1433 E 65TH PL 6431 S ELLIS AVE 6439 S RHAVLAND AVE 6349 S GREENWOOD AVE | Owned by City | - - - | RT-4 C1-2 RT-4 RT-4 RT-4 RM-5 RS-3 RM-5 RS-3 RS-3 RT-4 RT-4 RM-5 RT-4 RT-4 RT-4 RT-4 RT-4 RT-4 | 20 ENGLEWOOD 20 WASHINGTON PARK 20 ENGLEWOOD 20 ENGLEWOOD 20 WOODLAWN 20 WOODLAWN 20 ENGLEWOOD 20 WOODLAWN 20 NEW CITY 20 NEW CITY 20 NEW CITY 20 WOODLAWN 20 NEW CITY 20 WOODLAWN | Partially Verified Partially Verified Verified Partially Verified Partially Verified Unverified Unverified Verified Verified Verified Verified Unverified Unverified Unverified Unverified Unverified Unverified Unverified Unverified Unverified Unverified Unverified Unverified Unverified Unverified Unverified Unverified Unverified Unverified Unverified Unverified | 9/20/1976 - 5/28/2004 - 6/16/2004 - 3/31/1978 - |
| 20-21-120-008-0000 20-21-122-019-0000 20-21-124-039-0000 20-21-114-041-0000 20-21-113-002-0000 20-15-401-011-0000 20-16-317-030-0000 20-16-317-030-0000 20-08-417-032-0000 20-08-411-016-0000 20-28-226-018-0000 20-08-319-021-0000 20-23-106-029-0000 20-23-106-029-0000 20-23-108-007-0000 20-23-108-007-0000 20-23-114-038-0000 | 6558 S STEWART AVE 6066 S STATE ST 420 W 65TH ST 6339 S NORMAL BLVD 6520 S CHAMPLAIN AVE 6035 S DR MARTIN LUTHER KING JR DR 6104 S STEWART AVE 6158 S INGLESIDE AVE 5322 S CARPENTER ST 5221 S CARPENTER ST 5221 S CARPENTER ST 5408 S RHODES AVE 5408 S LOOMIS BLVD 1433 E 65TH PL 6431 S ELLIS AVE 6419 S MARYLAND AVE 6349 S GREENWOOD AVE 6556 S INGLESIDE AVE | Owned by City | - - - - - - | RT-4 C1-2 RT-4 RT-4 RT-4 RM-5 RS-3 RM-5 RS-3 RS-3 RT-4 RT-4 RM-5 RT-4 RT-4 RT-4 RT-4 RT-4 | 20 ENGLEWOOD 20 WASHINGTON PARK 20 ENGLEWOOD 20 ENGLEWOOD 20 WOODLAWN 20 WOODLAWN 20 ENGLEWOOD 20 WOODLAWN 20 NEW CITY 20 WOODLAWN 20 NEW CITY 20 WOODLAWN 20 NEW CITY 20 WOODLAWN | Partially Verified Partially Verified Verified Partially Verified Partially Verified Unverified Partially Verified Verified Verified Verified Verified Verified Unverified Unverified Unverified Unverified Unverified Unverified Unverified Unverified Unverified Unverified Unverified Unverified Unverified Unverified Unverified Unverified Unverified Unverified | 9/20/1976 - 5/28/2004 - 6/16/2004 - 3/31/1978 - |
| 20-21-120-008-0000 20-21-122-019-0000 20-12-122-019-0000 20-12-114-041-0000 20-21-113-002-0000 20-22-220-027-0000 20-15-401-011-0000 20-16-317-030-0000 20-16-317-030-0000 20-08-417-032-0000 20-08-411-016-0000 20-28-216-018-0000 20-28-226-011-0000 20-23-106-029-0000 20-23-109-002-0000 20-23-109-002-0000 20-23-114-038-0000 20-23-114-038-0000 20-23-116-038-0000 | 6558 S STEWART AVE 6066 S STATE ST 420 W 65TH ST 6359 S NORMAL BLUD 6520 S CHAMPLAIN AVE 6035 D R MARTIN LUTHER KING JR DR 6104 S STEWARTIN LUTHER KING JR DR 6104 S STEWART AVE 6158 S INGLESIDE AVE 5322 S CARPENTER ST 5231 S CARPENTER ST 5231 S CARPENTER ST 6608 S RHODES AVE 5408 S LOOMIS BLVD 1433 E 65TH PL 6431 S ELLIS AVE 6419 S MARYLAND AVE 6349 S GREENWOOD AVE 6556 S INGLESIDE AVE | Owned by City | | RT-4 C1-2 RT-4 RT-4 RT-4 RM-5 RS-3 RM-5 RS-3 RT-4 RT-4 RT-4 RT-4 RT-4 RT-4 RT-4 RT-4 | 20 ENGLEWOOD 20 WASHINGTON PARK 20 ENGLEWOOD 20 ENGLEWOOD 20 WOODLAWN 20 WOODLAWN 20 ENGLEWOOD 20 WOODLAWN 20 ENGLEWOOD 20 WOODLAWN 20 NEW CITY 20 NEW CITY 20 NEW CITY 20 NEW CITY 20 WOODLAWN | Partially Verified Partially Verified Verified Partially Verified Partially Verified Unverified Partially Verified Verified Verified Verified Verified Unverified Unverified Unverified Unverified Unverified Unverified Unverified Unverified Unverified Unverified Unverified Unverified Unverified Unverified Unverified Unverified Unverified Unverified Unverified Unverified Unverified Unverified Unverified Unverified Unverified Unverified Unverified U | 9/20/1976 - 5/28/2004 - 6/16/2004 - 3/31/1978 - |
| 20-21-120-008-0000 20-21-122-019-0000 20-21-122-019-0000 20-21-114-041-0000 20-21-113-002-0000 20-12-113-002-0000 20-15-401-011-0000 20-16-317-030-0000 20-18-417-032-0000 20-08-417-032-0000 20-08-411-016-0000 20-22-226-018-0000 20-23-106-029-0000 20-23-106-029-0000 20-23-114-038-0000 20-23-114-038-0000 20-23-114-038-0000 20-23-114-038-0000 20-23-114-038-0000 20-23-114-038-0000 20-23-114-038-0000 20-23-114-038-0000 20-23-114-038-0000 20-23-114-038-0000 | 6558 S STEWART AVE 6066 S STATE ST 420 W 6571 ST 6359 S NORMAL BLVD 6520 S CHAMPLAIN AVE 6035 S DR MARTIN LUTHER KING JR DR 6104 S STEWART AVE 6158 S INGLESIDE AVE 5322 S CARPENTER ST 5221 S CARPENTER ST 5231 S CARPENTER ST 6608 S RHODES AVE 5408 S LOOMIS BLVD 1433 E 65TH PL 6431 S ELLIS AVE 6439 S RERVLAND AVE 6349 S GREENWOOD AVE 6556 S INGLESIDE AVE 6310 S GREENWOOD AVE 61316 KERSENWOOD AVE | Owned by City | - - - - - - | RT-4 C1-2 RT-4 RT-4 RT-4 RM-5 RS-3 RM-5 RS-3 RT-4 RT-4 RT-4 RT-4 RT-4 RT-4 RT-4 RT-4 | 20 ENGLEWOOD 20 WASHINGTON PARK 20 ENGLEWOOD 20 ENGLEWOOD 20 WOODLAWN 20 WOODLAWN 20 ENGLEWOOD 20 WOODLAWN 20 NEW CITY 20 NEW CITY 20 WOODLAWN | Partially Verified Partially Verified Verified Partially Verified Partially Verified Unverified Partially Verified Verified Verified Verified Verified Unverified Unverified Unverified Unverified Unverified Unverified Unverified Unverified Unverified Unverified Unverified Unverified Unverified Unverified Unverified Unverified Unverified Unverified Unverified Unverified Unverified Unverified Unverified Unverified Unverified Unverified Unverified Unverified Unverified Unverified Unverified Unverified Unverified Unverified Unverified Unverified Unverified Unverified Unverified Unverified Unverified Unverified Unverified Unverified Unverified Unverified Unverified Unverified Unverified Unverified Unverified Unverified Unverified Unverified Unverified Unverified Unverified Unverified Unverified Unverified Unverified Unverified Unverified Unverified Unverified Unverified Unverified Unverified Unverified Unverified Unverified Unverified Unverified Unverified Unverified Unverified Unverified Unverified Unverified Unverified Unverified Unverified Unverified Unverified Unverified Unverified Unverified Unverified Unverified Unverified Unverified Unverified Unverified Unverified Unverified Unverified Unverified Unverified Unverified Unverified Unverified Unverified Unverified Unverified Unverified Unverified Unverified Unverified Unverified Unverified Unverified Unverified Unverified Unverified Unverified Unverified Unverified Unverified Unverified Unverified Unverified Unverified Unverified Unverified Unverified Unverified Unverified Unverified Unverified Unverified Unverified Unverified Unverified Unverified Unverified Unverified Unverified Unverified Unverified Unverified Unverified Unverified Unverified Unverified Unverified Unverified Unverified Unverified Unverified Unverified Unverified Unverified Unverified Unverified Unverified Unverified Unverified | 9/20/1976 - 5/28/2004 - 6/16/2004 - 3/31/1978 - 1/14/2002 - |
| 20-21-120-008-0000 20-21-122-019-0000 20-21-122-019-0000 20-21-114-041-0000 20-21-114-041-0000 20-12-130-0000 20-15-401-011-0000 20-16-317-030-0000 20-18-308-037-0000 20-08-417-032-0000 20-08-411-016-0000 20-08-319-021-0000 20-23-106-029-0000 20-23-106-029-0000 20-23-106-029-0000 20-23-106-039-0000 20-23-106-039-0000 20-23-106-039-0000 20-23-106-039-0000 20-23-106-039-0000 20-08-305-007-0000 | 6558 S STEWART AVE 6066 S STATE ST 420 W 6571 ST 6339 S NORMAL BLVD 6520 S CHAMPLAIN AVE 6035 S DR MARTIN LUTHER KING JR DR 6104 S STEWART AVE 6158 S INGLESIDE AVE 5322 S CARPENTER ST 5221 S CARPENTER ST 5221 S CARPENTER ST 5231 S CARPENTER ST 6608 S RHODES AVE 5408 S LOOMIS BLVD 1433 E 6571 PL 6431 S ELLIS AVE 6419 S MARYLAND AVE 6539 S GREENWOOD AVE 6556 S INGLESIDE AVE 6310 S GREENWOOD AVE 134 E 6580 ST 1340 W 51ST ST | Owned by City | | RT-4 C1-2 RT-4 RT-4 RT-4 RT-5 RS-3 RM-5 RS-3 RT-4 RT-4 RT-4 RT-4 RT-4 RT-4 RT-4 RT-4 | 20 ENGLEWOOD 20 WASHINGTON PARK 20 ENGLEWOOD 20 ENGLEWOOD 20 ENGLEWOOD 20 WOODLAWN 20 ENGLEWOOD 20 WOODLAWN 20 ENGLEWOOD 20 WOODLAWN 20 NEW CITY 20 NEW CITY 20 WOODLAWN 20 NEW CITY 20 WOODLAWN 20 NEW CITY | Partially Verified Partially Verified Verified Partially Verified Partially Verified Unverified Partially Verified Verified Verified Verified Verified Unverified Unverified Unverified Unverified Unverified Unverified Unverified Unverified Unverified Unverified Unverified Unverified Unverified Unverified Unverified Unverified Unverified Unverified Unverified Unverified Unverified Unverified Unverified Unverified Unverified Unverified Unverified Unverified Unverified Unverified Unverified Unverified Unverified Unverified Unverified Unverified Unverified Unverified Unverified Unverified Unverified Unverified Unverified Unverified Unverified Unverified Unverified Unverified Unverified Unverified Unverified Unverified Unverified Unverified Unverified Unverified Unverified Unverified Unverified Unverified Unverified Unverified Unverified Unverified Unverified Unverified Unverified Unverified Unverified Unverified Unverified Unverified Unverified Unverified Unverified Unverified Unverified Unverified Unverified Unverified Unverified Unverified Unverified Unverified Unverified Unverified Unverified Unverified Unverified Unverified Unverified Unverified Unverified Unverified Unverified Unverified Unverified Unverified Unverified Unverified Unverified Unverified Unverified Unverified Unverified Unverified Unverified Unverified Unverified Unverified Unverified Unverified Unverified Unverified Unverified Unverified Unverified Unverified Unverified Unverified Unverified Unverified Unverified Unverified Unverified Unverified Unverified Unverified Unverified Unverified Unverified Unverified Unverified Unverified Unverified Unverified Unverified Unverified Unverified Unverified Unverified Unverified Unverified Unverified Unverified Unverified Unverified Unverified Unverified Unverified Unverified Unverified Unverified Unverified Unverified Unverified Unverified | 9/20/1976 - 5/28/2004 - 6/16/2004 - 3/31/1978 - |
| 20-21-120-008-0000 20-21-122-019-0000 20-21-122-019-0000 20-21-114-041-0000 20-21-113-002-0000 20-22-20-027-0000 20-15-401-011-0000 20-16-317-030-0000 20-16-317-030-0000 20-08-417-032-0000 20-08-411-016-0000 20-28-216-018-0000 20-23-216-018-0000 20-23-106-029-0000 20-23-109-002-0000 20-23-109-002-0000 20-23-106-039-0000 20-13-109-0000 20-13-109-00000 20-13-109-00000 20-13-109-000000 20-13-109-0000000000000000000000000000000 | 6558 S STEWART AVE 6066 S STATE ST 420 W 65TH ST 6359 S NORMAL BLUD 6520 S CHAMPLAIN AVE 6035 D R MARTIN LUTHER KING JR DR 6104 S STEWART AVE 6158 S INGLESIDE AVE 5322 S CARPENTER ST 5231 S CARPENTER ST 5231 S CARPENTER ST 6608 S RHODES AVE 5408 S LOOMIS BLVD 1433 E 65TH PL 6431 S ELLIS AVE 6419 S MARYLAND AVE 6349 S GREENWOOD AVE 6349 S GREENWOOD AVE 6310 S GREENWOOD AVE 1134 E 63RD ST 1307 W 51ST ST 5755 S STATE ST | Owned by City | | RT-4 C1-2 RT-4 RT-4 RT-4 RM-5 RS-3 RM-5 RS-3 RT-4 RT-4 RT-4 RT-4 RT-4 RT-4 RT-4 RT-4 | 20 ENGLEWOOD 20 WASHINGTON PARK 20 ENGLEWOOD 20 ENGLEWOOD 20 WOODLAWN 20 WOODLAWN 20 ENGLEWOOD 20 WOODLAWN 20 ENGLEWOOD 20 WOODLAWN 20 NEW CITY 20 NEW CITY 20 NEW CITY 20 WOODLAWN 20 NEW CITY 20 WASHINGTON PARK | Partially Verified Partially Verified Verified Partially Verified Partially Verified Unverified Unverified Verified Verified Verified Verified Unverified Unverified Unverified Unverified Unverified Unverified Unverified Unverified Unverified Unverified Unverified Unverified Unverified Unverified Unverified Unverified Unverified Unverified Unverified Unverified Unverified Unverified Unverified Unverified Unverified Unverified Unverified Unverified Unverified Unverified Unverified Unverified Unverified Unverified Unverified Unverified Unverified Unverified Unverified Unverified Unverified Unverified Unverified Unverified Unverified Unverified Unverified Unverified Unverified Unverified Unverified Unverified Unverified Unverified Unverified Unverified Unverified Unverified Unverified Unverified Unverified Unverified Unverified Unverified Unverified Unverified Unverified Unverified Unverified Unverified Unverified Unverified Unverified Unverified Unverified Unverified Unverified Unverified Unverified Unverified Unverified Unverified Unverified Unverified Unverified Unverified Unverified Unverified Unverified Unverified Unverified Unverified Unverified Unverified Unverified Unverified Unverified Unverified Unverified Unverified Unverified Unverified Unverified Unverified Unverified Unverified Unverified Unverified Unverified Unverified Unverified Unverified Unverified Unverified Unverified Unverified Unverified Unverified Unverified Unverified Unverified Unverified Unverified Unverified Unverified Unverified Unverified Unverified Unverified Unverified Unverified Unverified Unverified Unverified Unverified Unverified Unverified Unverified Unverified Unverified Unverified Unverified Unverified Unverified Unverified Unverified Unverified Unverified Unverified Unverified Unverified Unverified Unverified Unverified Unverified Unverified Unverified Unverifi | 9/20/1976 - 5/28/2004 - 6/16/2004 - 3/31/1978 - 1/14/2002 - |
| 20-21-120-008-0000 20-21-122-019-0000 20-21-124-019-0000 20-21-114-041-0000 20-21-113-002-0000 20-12-30-0000 20-13-401-011-0000 20-13-401-011-0000 20-13-401-011-0000 20-14-308-037-0000 20-08-411-016-0000 20-08-411-016-0000 20-08-411-016-0000 20-23-106-029-0000 20-23-106-029-0000 20-23-104-0000 20-23-114-038-0000 20-23-114-038-0000 20-23-114-038-0000 20-13-113-018-0000 20-13-113-018-0000 20-13-113-018-0000 20-15-117-011-0000 | 6558 S STEWART AVE 6066 S STATE ST 420 W 6571 ST 6359 S NORMAL BLVD 6520 S CHAMPLAIN AVE 6035 D S MARTIN LUTHER KING JR DR 6104 S STEWART AVE 6158 S INGLESIDE AVE 5322 S CARPENTER ST 5231 S CARPENTER ST 5231 S CARPENTER ST 6608 S RHODES AVE 5408 S LOOMIS BLVD 1433 E 65TH PL 6431 S ELLIS AVE 6431 S ELLIS AVE 6349 S GREENWOOD AVE 6349 S GREENWOOD AVE 6310 S GREENWOOD AVE 1134 E 63RD ST 1307 W 515T ST 5755 S STATE ST 5755 S STATE ST | Owned by City | | RT-4 C1-2 RT-4 RT-4 RT-4 RT-5 RS-3 RM-5 RS-3 RT-4 RT-4 RT-4 RT-4 RT-4 RT-4 RT-4 RT-4 | 20 ENGLEWOOD 20 WASHINGTON PARK 20 ENGLEWOOD 20 ENGLEWOOD 20 WOODLAWN 20 WOODLAWN 20 ENGLEWOOD 20 WOODLAWN 20 NEW CITY 20 NEW CITY 20 WOODLAWN 20 WOOD | Partially Verified Partially Verified Verified Partially Verified Partially Verified Unverified Partially Verified Verified Verified Verified Verified Unverified Unverified Unverified Unverified Unverified Unverified Unverified Unverified Unverified Unverified Unverified Unverified Unverified Unverified Unverified Unverified Unverified Unverified Unverified Unverified Unverified Unverified Unverified Unverified Unverified Unverified Unverified Unverified Unverified Unverified Unverified Unverified Unverified Unverified Unverified Unverified Unverified Unverified Unverified Unverified Unverified Unverified Unverified Unverified Unverified Unverified Unverified Unverified Unverified Unverified Unverified Unverified Unverified Unverified Unverified Unverified Unverified Unverified Unverified Unverified Unverified Unverified Unverified Unverified Unverified Unverified Unverified Unverified Unverified Unverified Unverified Unverified Unverified Unverified Unverified Unverified Unverified Unverified Unverified Unverified Unverified Unverified Unverified Unverified Unverified Unverified Unverified Unverified Unverified Unverified Unverified Unverified Unverified Unverified Unverified Unverified Unverified Unverified Unverified Unverified Unverified Unverified Unverified Unverified Unverified Unverified Unverified Unverified Unverified Unverified Unverified Unverified Unverified Unverified Unverified Unverified Unverified Unverified Unverified Unverified Unverified Unverified Unverified Unverified Unverified Unverified Unverified Unverified Unverified Unverified Unverified Unverified Unverified Unverified Unverified Unverified Unverified Unverified Unverified Unverified Unverified Unverified Unverified Unverified Unverified Unverified Unverified Unverified Unverified Unverified Unverified Unverified Unverified Unverified Unverified Unverified Unverified | 9/20/1976 - 5/28/2004 - 6/16/2004 - 3/31/1978 - 1/14/2002 - |
| 20-21-120-008-0000 20-21-122-019-0000 20-21-122-019-0000 20-21-114-041-0000 20-21-113-002-0000 20-22-20-027-0000 20-15-401-011-0000 20-16-317-030-0000 20-16-317-030-0000 20-08-417-032-0000 20-08-411-016-0000 20-28-216-018-0000 20-23-216-018-0000 20-23-106-029-0000 20-23-109-002-0000 20-23-109-002-0000 20-23-106-039-0000 20-13-109-0000 20-13-109-00000 20-13-109-00000 20-13-109-000000 20-13-109-0000000000000000000000000000000 | 6558 S STEWART AVE 6066 S STATE ST 420 W 65TH ST 6359 S NORMAL BLUD 6520 S CHAMPLAIN AVE 6035 D R MARTIN LUTHER KING JR DR 6104 S STEWART AVE 6158 S INGLESIDE AVE 5322 S CARPENTER ST 5231 S CARPENTER ST 5231 S CARPENTER ST 6608 S RHODES AVE 5408 S LOOMIS BLVD 1433 E 65TH PL 6431 S ELLIS AVE 6419 S MARYLAND AVE 6349 S GREENWOOD AVE 6349 S GREENWOOD AVE 6310 S GREENWOOD AVE 1134 E 63RD ST 1307 W 51ST ST 5755 S STATE ST | Owned by City | | RT-4 C1-2 RT-4 RT-4 RT-4 RT-5 RS-3 RS-3 RS-3 RS-3 RT-4 RT-4 RT-4 RT-4 RT-4 RT-4 RT-4 RT-4 | 20 ENGLEWOOD 20 WASHINGTON PARK 20 ENGLEWOOD 20 ENGLEWOOD 20 WOODLAWN 20 WOODLAWN 20 ENGLEWOOD 20 WOODLAWN 20 ENGLEWOOD 20 WOODLAWN 20 NEW CITY 20 NEW CITY 20 NEW CITY 20 WOODLAWN 20 NEW CITY 20 WASHINGTON PARK | Partially Verified Partially Verified Verified Partially Verified Partially Verified Unverified Unverified Verified Verified Verified Verified Unverified Unverified Unverified Unverified Unverified Unverified Unverified Unverified Unverified Unverified Unverified Unverified Unverified Unverified Unverified Unverified Unverified Unverified Unverified Unverified Unverified Unverified Unverified Unverified Unverified Unverified Unverified Unverified Unverified Unverified Unverified Unverified Unverified Unverified Unverified Unverified Unverified Unverified Unverified Unverified Unverified Unverified Unverified Unverified Unverified Unverified Unverified Unverified Unverified Unverified Unverified Unverified Unverified Unverified Unverified Unverified Unverified Unverified Unverified Unverified Unverified Unverified Unverified Unverified Unverified Unverified Unverified Unverified Unverified Unverified Unverified Unverified Unverified Unverified Unverified Unverified Unverified Unverified Unverified Unverified Unverified Unverified Unverified Unverified Unverified Unverified Unverified Unverified Unverified Unverified Unverified Unverified Unverified Unverified Unverified Unverified Unverified Unverified Unverified Unverified Unverified Unverified Unverified Unverified Unverified Unverified Unverified Unverified Unverified Unverified Unverified Unverified Unverified Unverified Unverified Unverified Unverified Unverified Unverified Unverified Unverified Unverified Unverified Unverified Unverified Unverified Unverified Unverified Unverified Unverified Unverified Unverified Unverified Unverified Unverified Unverified Unverified Unverified Unverified Unverified Unverified Unverified Unverified Unverified Unverified Unverified Unverified Unverified Unverified Unverified Unverified Unverified Unverified Unverified Unverified Unverified Unverified Unverifi | 9/20/1976 - 5/28/2004 - 6/16/2004 - 3/31/1978 - 1/14/2002 - |
| 20-21-120-008-0000 20-21-122-019-0000 20-21-122-019-0000 20-21-114-041-0000 20-21-114-041-0000 20-21-13-002-0000 20-15-401-011-0000 20-16-317-030-0000 20-18-308-037-0000 20-08-417-032-0000 20-08-411-016-0000 20-28-226-018-0000 20-28-319-021-0000 20-23-106-029-0000 20-23-106-029-0000 20-23-106-039-0000 20-23-106-039-0000 20-23-106-039-0000 20-15-113-018-0000 20-15-113-018-0000 20-15-113-018-0000 20-15-113-018-0000 20-16-213-012-0000 | 6558 S STEWART AVE 6066 S STATE ST 420 W 65TH ST 6359 S NORMAL BLVD 6520 S CHAMPLAIN AVE 6035 S DR MARTIN LUTHER KING JR DR 6104 S STEWART AVE 6158 S INGLESIDE AVE 5322 S CARPENTER ST 5231 S CARPENTER ST 6608 S RHODES AVE 5408 S LOOMIS BLVD 1433 E 65TH PL 6431 S ELIIS AVE 6419 S MARYLAND AVE 6349 S GREENWOOD AVE 6536 S INGLESIDE AVE 1334 E 63RD ST 1307 W 51ST ST 5755 S STATE ST 57551 S PRAIRIE AVE 5729 S LA SALLE ST | Owned by City | | RT-4 C1-2 RT-4 RT-4 RT-4 RT-5 RS-3 RS-3 RS-3 RS-3 RS-3 RT-4 RT-4 RT-4 RT-4 RT-4 RT-4 RT-4 RT-4 | 20 ENGLEWOOD 20 WASHINGTON PARK 20 ENGLEWOOD 20 ENGLEWOOD 20 ENGLEWOOD 20 WOODLAWN 20 WOODLAWN 20 ENGLEWOOD 20 WOODLAWN 20 NEW CITY 20 NEW CITY 20 WOODLAWN 20 NEW CITY 20 WOODLAWN 20 NEW CITY 20 WASHINGTON PARK 20 WASHINGTON PARK 20 ENGLEWOOD | Partially Verified Partially Verified Verified Partially Verified Partially Verified Unverified Partially Verified Verified Verified Verified Verified Unverified Unverified Unverified Unverified Unverified Unverified Unverified Unverified Unverified Unverified Unverified Unverified Unverified Unverified Unverified Unverified Unverified Unverified Unverified Unverified Unverified Unverified Unverified Unverified Unverified Unverified Unverified Unverified Unverified Unverified Unverified Unverified Unverified Unverified Unverified Unverified Unverified Unverified Unverified Unverified Unverified Unverified Unverified Unverified Unverified Unverified Unverified Unverified Unverified Unverified Unverified Unverified Unverified Unverified Unverified Unverified Unverified Unverified Unverified Unverified Unverified Unverified Unverified Unverified Unverified Unverified Unverified Unverified Unverified Unverified Unverified Unverified Unverified Unverified Unverified Unverified Unverified Unverified Unverified Unverified Unverified Unverified Unverified Unverified Unverified Unverified Unverified Unverified Unverified Unverified Unverified Unverified Unverified Unverified Unverified Unverified Unverified Unverified Unverified Unverified Unverified Unverified Unverified Unverified Unverified Unverified Unverified Unverified Unverified Unverified Unverified Unverified Unverified Unverified Unverified Unverified Unverified Unverified Unverified Unverified Unverified Unverified Unverified Unverified Unverified Unverified Unverified Unverified Unverified Unverified Unverified Unverified Unverified Unverified Unverified Unverified Unverified Unverified Unverified Unverified Unverified Unverified Unverified Unverified Unverified Unverified Unverified Unverified Unverified Unverified Unverified Unverified Unverified Unverified Unverified Unverified Unverified | 9/20/1976 - 5/28/2004 - 6/16/2004 - 3/31/1978 - 1/14/2002 |
| 20-21-120-008-0000 20-21-122-019-0000 20-21-122-019-0000 20-21-114-041-0000 20-21-113-002-0000 20-22-20-027-0000 20-15-401-011-0000 20-16-317-030-0000 20-16-317-030-0000 20-08-417-032-0000 20-08-411-016-0000 20-08-411-016-0000 20-23-220-011-0000 20-23-210-0000 20-23-210-0000 20-23-109-0000 20-23-109-002-0000 20-23-109-002-0000 20-23-109-0000 20-13-113-018-0000 20-15-117-011-0000 20-15-117-011-0000 20-16-213-012-0000 | 6558 S STEWART AVE 6066 S STATE ST 420 W 65TH ST 6359 S NORMAL BLVD 6520 S CHAMPLAIN AVE 6035 D R MARTIN LUTHER KING JR DR 6104 S STEWART AVE 6158 S INGLESIDE AVE 5322 S CARPENTER ST 5221 S CARPENTER ST 5231 S CARPENTER ST 6608 S RHODES AVE 5408 S LOOMIS BLVD 1433 E 65TH PL 6431 S ELLIS AVE 64419 S MARYLAND AVE 6349 S GREENWOOD AVE 6349 S GREENWOOD AVE 6349 S GREENWOOD AVE 1134 E 63RD ST 1307 W 51ST ST 5755 S STATE ST 5751 S PRAIRIE AVE 5729 S LA SALLE ST 5801 S PRINCETON AVE | Owned by City | | RT-4 C1-2 RT-4 RT-4 RT-4 RT-5 RS-3 RM-5 RS-3 RS-3 RT-4 RT-4 RT-4 RT-4 RT-4 RT-4 RT-4 RT-4 | 20 ENGLEWOOD 20 WASHINGTON PARK 20 ENGLEWOOD 20 ENGLEWOOD 20 WOODLAWN 20 WOODLAWN 20 ENGLEWOOD 20 WOODLAWN 20 ENGLEWOOD 20 WOODLAWN 20 NEW CITY 20 WOODLAWN 20 WOO | Partially Verified Partially Verified Verified Partially Verified Partially Verified Unverified Unverified Verified Verified Verified Verified Unverified Unverified Unverified Unverified Unverified Unverified Unverified Unverified Unverified Unverified Unverified Unverified Unverified Unverified Unverified Unverified Unverified Unverified Unverified Unverified Unverified Unverified Unverified Unverified Unverified Unverified Unverified Unverified Unverified Unverified Unverified Unverified Unverified Unverified Unverified Unverified Unverified Unverified Unverified Unverified Unverified Unverified Unverified Unverified Unverified Unverified Unverified Unverified Unverified Unverified Unverified Unverified Unverified Unverified Unverified Unverified Unverified Unverified Unverified Unverified Unverified Unverified Unverified Unverified Unverified Unverified Unverified Unverified Unverified Unverified Unverified Unverified Unverified Unverified Unverified Unverified Unverified Unverified Unverified Unverified Unverified Unverified Unverified Unverified Unverified Unverified Unverified Unverified Unverified Unverified Unverified Unverified Unverified Unverified Unverified Unverified Unverified Unverified Unverified Unverified Unverified Unverified Unverified Unverified Unverified Unverified Unverified Unverified Unverified Unverified Unverified Unverified Unverified Unverified Unverified Unverified Unverified Unverified Unverified Unverified Unverified Unverified Unverified Unverified Unverified Unverified Unverified Unverified Unverified Unverified Unverified Unverified Unverified Unverified Unverified Unverified Unverified Unverified Unverified Unverified Unverified Unverified Unverified Unverified Unverified Unverified Unverified Unverified Unverified Unverified Unverified Unverified Unverified Unverified Unverified Unverified Unverified Unverifi | 9/20/1976 - 5/28/2004 - 6/16/2004 - 3/31/1978 - 1/14/2002 |
| 20-21-120-008-0000 20-21-122-019-0000 20-12-122-019-0000 20-12-114-041-0000 20-21-114-041-0000 20-21-113-002-0000 20-12-20-002-0000 20-15-401-011-0000 20-16-317-030-0000 20-16-317-030-0000 20-08-411-016-0000 20-08-411-016-0000 20-08-319-021-0000 20-23-106-029-0000 20-23-109-0000 20-23-109-0000 20-23-109-0000 20-23-109-0000 20-13-113-018-0000 20-15-117-011-0000 20-15-117-011-0000 20-16-217-001-0000 20-16-217-001-0000 20-16-217-001-0000 20-16-217-001-0000 20-16-217-001-0000 20-16-217-001-0000 20-16-217-001-0000 20-16-117-001-0000 20-16-117-001-0000 20-16-117-001-0000 20-16-117-001-0000 20-16-117-001-0000 20-16-117-001-0000 20-16-117-001-0000 20-16-117-001-0000 20-16-117-003-0000 20-15-112-1023-0000 | 6558 S STEWART AVE 6066 S STATE ST 420 W 65TH ST 6359 S NORMAL BLVD 6520 S CHAMPLAIN AVE 6035 D S MARTIN LUTHER KING JR DR 6104 S STEWART AVE 6138 S INGLESIDE AVE 5322 S CARPENTER ST 5231 S CARPENTER ST 5231 S CARPENTER ST 6608 S RHODES AVE 5408 S LOOMIS BLVD 1433 E 65TH PL 6431 S ELLIS AVE 64419 S MARYLAND AVE 6349 S GREENWOOD AVE 6349 S GREENWOOD AVE 1134 E 63RD ST 1307 W 51ST ST 5751 S PRAIRIE AVE 5751 S PRAIRIE AVE 5791 S PRAIRIE AVE 5529 S LA SALLE ST 5801 S PRINCETON AVE 5529 S STEWART AVE 6138 S PRINCETON AVE 5530 S INDIANA AVE | Owned by City | | RT-4 C1-2 RT-4 RT-4 RT-4 RT-5 RS-3 RM-5 RS-3 RS-3 RT-4 RT-4 RM-5 RT-4 RT-4 RT-4 RT-4 RT-4 RT-4 RT-2 B3-2 B3-2 B3-2 B3-2 B3-2 B3-3 RS-3 RS-3 RS-3 RS-3 RS-3 RS-3 RS-3 R | 20 ENGLEWOOD 20 WASHINGTON PARK 20 ENGLEWOOD 20 ENGLEWOOD 20 WOODLAWN 20 WOODLAWN 20 ENGLEWOOD 20 WOODLAWN 20 ENGLEWOOD 20 WOODLAWN 20 NEW CITY 20 WOODLAWN 20 ENGLEWOOD 20 ENGLEWOOD 20 ENGLEWOOD 20 ENGLEWOOD 20 ENGLEWOOD 20 WASHINGTON PARK | Partially Verified Partially Verified Verified Verified Invertified Unverified Unverified Unverified Verified Verified Verified Verified Verified Verified Verified Unverified | 9/20/1976 - 5/28/2004 - 6/16/2004 - 3/31/1978 - 1/14/2002 |
| 20-21-120-008-0000 20-21-122-019-0000 20-21-122-019-0000 20-21-114-041-0000 20-21-114-041-0000 20-21-13-002-0000 20-15-401-011-0000 20-16-317-030-0000 20-16-317-030-0000 20-18-319-03000 20-08-411-016-0000 20-28-210-110-0000 20-28-210-0000 20-23-106-029-0000 20-23-106-039-0000 20-23-106-039-0000 20-23-106-039-0000 20-23-106-039-0000 20-23-106-039-0000 20-15-113-018-0000 20-16-213-011-0000 20-16-213-011-0000 20-16-213-011-0000 20-16-217-001-0000 20-16-217-001-0000 20-16-217-001-0000 20-16-117-001-0000 20-16-117-001-0000 20-16-117-001-0000 20-16-117-001-0000 20-15-111-012-00000 20-15-111-012-00000 20-15-111-012-00000 20-15-111-012-00000 20-15-111-012-00000 20-15-111-012-00000 20-15-111-012-00000 20-15-111-012-00000 20-15-111-012-00000 20-15-111-012-00000 | 6558 S STEWART AVE 6066 S STATE ST 420 W 6571 ST 6339 S NORMAL BLVD 6520 S CHAMPLAIN AVE 6035 D R MARTIN LUTHER KING JR DR 6104 S STEWART AVE 6138 S INGLESIDE AVE 5322 S CARPENTER ST 5231 S CARPENTER ST 5231 S CARPENTER ST 6608 S RHODES AVE 5408 S LOOMIS BLVD 1433 E 65TH PL 6431 S ELLIS AVE 6431 S ELLIS AVE 6349 S GREENWOOD AVE 6349 S GREENWOOD AVE 6349 S GREENWOOD AVE 1134 E 63RD ST 1307 W 51ST ST 5755 S STATE ST 5751 S PRAIRIE AVE 5729 S LA SALLE ST 5801 S PRINCETON AVE 5529 S STEWART AVE 6138 S PRINCETON AVE 5530 S INDIANA AVE | Owned by City | | RT-4 C1-2 RT-4 RT-4 RT-4 RT-5 RS-3 RS-3 RS-3 RS-3 RT-4 RT-4 RT-4 RT-4 RT-4 RT-4 RT-4 RT-4 | 20 ENGLEWOOD 20 WASHINGTON PARK 20 ENGLEWOOD 20 ENGLEWOOD 20 WOODLAWN 20 ENGLEWOOD 20 WOODLAWN 20 ENGLEWOOD 20 WOODLAWN 20 NEW CITY 20 WOODLAWN 20 ENGLEWOOD 20 WASHINGTON PARK | Partially Verified Partially Verified Verified Verified Inverified Unverified Unverified Verified Verified Verified Verified Verified Verified Verified Unverified | 9/20/1976 - 5/28/2004 - 6/16/2004 - 3/31/1978 - 1/14/2002 |
| 20-21-120-008-0000 20-21-122-013-0000 20-21-122-013-0000 20-21-114-041-0000 20-21-114-041-0000 20-21-113-002-0000 20-15-401-011-0000 20-16-317-030-0000 20-18-401-011-0000 20-08-417-032-0000 20-08-417-032-0000 20-08-419-010-0000 20-23-226-018-0000 20-23-106-029-0000 20-23-106-029-0000 20-23-106-029-0000 20-23-106-029-0000 20-23-106-029-0000 20-23-106-029-0000 20-23-106-029-0000 20-23-106-029-0000 20-23-106-029-0000 20-15-113-018-0000 20-16-217-001-0000 20-16-217-001-0000 20-16-217-001-0000 20-16-217-001-0000 20-16-112-001-0000 20-16-112-001-0000 20-16-112-001-0000 20-16-112-001-0000 20-16-112-001-0000 20-15-112-003-0000 20-15-112-003-0000 20-15-112-003-0000 20-15-112-003-0000 20-15-112-003-0000 20-15-315-016-0000 | 6558 S STEWART AVE 6066 S STATE ST 420 W 65TH ST 6359 S NORMAL BLVD 6520 S CHAMPLAIN AVE 6035 S DR MARTIN LUTHER KING JR DR 6104 S STEWART AVE 6158 S INGLESIDE AVE 5322 S CARPENTER ST 5231 S CARPENTER ST 5231 S CARPENTER ST 6608 S RHODES AVE 5408 S LOOMIS BLVD 1433 E 65TH PL 6431 S ELIIS AVE 6419 S MARYLAND AVE 6349 S GREENWOOD AVE 6556 S INGLESIDE AVE 6310 S GREENWOOD AVE 134 E 63RD ST 1307 W 51ST ST 5755 S STATE ST 5751 S PRAIRIE AVE 5729 S LA SALLE ST 5801 S PRINCETON AVE 5830 S INDIANA AVE 6125 S INDIANA AVE | Owned by City | | RT-4 C1-2 RT-4 RT-4 RT-4 RT-4 RT-5 RS-3 RM-5 RS-3 RS-3 RT-4 RT-4 RT-4 RT-4 RT-4 RT-4 RT-2 B1-2 B3-2 B1-2 B3-2 B1-2 B3-3 RS-3 RS-3 RS-3 RS-3 RS-3 RS-3 RM-5 RM-5 RM-5 | 20 ENGLEWOOD 20 WASHINGTON PARK 20 ENGLEWOOD 20 ENGLEWOOD 20 WOODLAWN 20 ENGLEWOOD 20 WOODLAWN 20 ENGLEWOOD 20 WOODLAWN 20 NEW CITY 20 NEW CITY 20 WOODLAWN 20 ENGLEWOOD 20 WASHINGTON PARK 20 WASHINGTON PARK 20 WASHINGTON PARK | Partially Verified Partially Verified Verified Verified Unverified Unverified Unverified Unverified Verified Verified Verified Verified Verified Verified Verified Verified Unverified | 9/20/1976 - 5/28/2004 - 6/16/2004 - 3/31/1978 - 1/14/2002 |
| 20-21-120-008-0000 20-21-122-019-0000 20-12-122-019-0000 20-12-114-041-0000 20-21-114-041-0000 20-21-113-002-0000 20-15-401-011-0000 20-16-317-030-0000 20-16-317-030-0000 20-08-411-016-0000 20-08-411-016-0000 20-08-319-021-0000 20-23-210-011-0000 20-23-103-007-0000 20-23-103-007-0000 20-23-103-007-0000 20-23-103-007-0000 20-15-113-018-0000 20-15-117-011-0000 20-16-217-001-0000 20-16-217-001-0000 20-16-217-001-0000 20-16-217-001-0000 20-16-217-001-0000 20-16-217-001-0000 20-16-217-001-0000 20-16-314-005-0000 20-15-314-058-0000 20-15-314-058-0000 20-15-314-058-0000 20-15-314-058-0000 20-15-314-058-0000 20-15-314-058-0000 20-15-314-058-0000 20-15-314-058-0000 20-15-314-058-0000 20-15-313-016-0000 | 6558 S STEWART AVE 6066 S STATE ST 420 W 65TH ST 6359 S NORMAL BLVD 6520 S CHAMPLAIN AVE 6035 D R MARTIN LUTHER KING JR DR 6104 S STEWART AVE 6158 S INGLESIDE AVE 5322 S CARPENTER ST 5231 S CARPENTER ST 5231 S CARPENTER ST 6608 S RHODES AVE 5408 S LOOMIS BLVD 1433 E 65TH PL 6431 S ELLIS AVE 64419 S MARYLAND AVE 6349 S GREENWOOD AVE 6349 S GREENWOOD AVE 1134 E 63RD ST 1307 W 51ST ST 5751 S PRAIRIE AVE 5751 S PRAIRIE AVE 5729 S LA SALLE ST 5801 S PRINCETON AVE 5529 S STEWART AVE 6138 S PRINCETON AVE 5530 S INDIANA AVE 6125 S INDIANA AVE 6125 S INDIANA AVE 6215 S INDIANA AVE 6215 SINDIANA AVE 6215 SINDIANA AVE | Owned by City | | RT-4 C1-2 RT-4 RT-4 RT-4 RT-5 RS-3 RM-5 RS-3 RS-3 RT-4 RM-5 RT-4 RM-5 RT-4 RT-4 RT-4 RT-4 RT-4 RT-4 RT-4 RT-4 | 20 ENGLEWOOD 20 WASHINGTON PARK 20 ENGLEWOOD 20 ENGLEWOOD 20 ENGLEWOOD 20 WOODLAWN 20 ENGLEWOOD 20 WOODLAWN 20 ENGLEWOOD 20 WOODLAWN 20 NEW CITY 20 WOODLAWN 20 ENGLEWOOD 20 ENGLEWOOD 20 ENGLEWOOD 20 ENGLEWOOD 20 ENGLEWOOD 20 ENGLEWOOD 20 WASHINGTON PARK | Partially Verified Partially Verified Verified Verified Partially Verified Inverified Unverified Unverified Unverified Verified Verified Verified Verified Verified Verified Unverified | 9/20/1976 - 5/28/2004 - 6/16/2004 - 3/31/1978 - 1/14/2002 |
| 20-21-120-008-0000 20-21-122-019-0000 20-21-122-019-0000 20-21-114-041-0000 20-21-114-041-0000 20-21-13-002-0000 20-15-401-011-0000 20-16-317-030-0000 20-16-317-030-0000 20-08-417-032-0000 20-08-411-016-0000 20-22-226-018-0000 20-23-103-001-0000 20-23-103-007-0000 20-23-103-007-0000 20-23-103-007-0000 20-23-104-007-0000 20-23-106-019-0000 20-23-106-019-0000 20-23-106-019-0000 20-23-106-019-0000 20-16-213-011-0000 20-16-213-011-0000 20-16-213-011-0000 20-16-213-011-0000 20-16-213-011-0000 20-16-313-015-0000 20-15-315-016-0000 20-15-315-016-0000 20-15-315-016-0000 20-15-315-016-0000 20-15-124-003-0000 | 6558 S STEWART AVE 6066 S STATE ST 420 W 65TH ST 6359 S NORMAL BLVD 6520 S CHAMPLAIN AVE 6035 D R MARTIN LUTHER KING JR DR 6104 S STEWART AVE 6158 S INGLESIDE AVE 5322 S CARPENTER ST 5231 S CARPENTER ST 5231 S CARPENTER ST 6608 S HOODES AVE 5408 S LOOMIS BLVD 1433 E 65TH PL 6431 S ELLIS AVE 6431 S ELLIS AVE 6439 S RERENWOOD AVE 6349 S GREENWOOD AVE 6349 S GREENWOOD AVE 1334 E 63RD ST 1307 W 51ST ST 5755 S STATE ST 5751 S PRAIRIE AVE 5729 S LA SALLE ST 5801 S PRINCETON AVE 5830 S INDLECTON AVE 5830 S INDLECTON AVE 5830 S INDLANA AVE 6125 S INDLANA AVE 6125 S INDLANA AVE 6217 S INDLANA AVE 5828 S CALUMET AVE 5815 S CALUMET AVE | Owned by City | | RT-4 C1-2 RT-4 RT-4 RT-4 RT-5 RS-3 RS-3 RS-3 RS-3 RS-3 RT-4 RT-4 RT-4 RT-4 RT-4 RT-4 RT-4 RT-4 | 20 ENGLEWOOD 20 WASHINGTON PARK 20 ENGLEWOOD 20 ENGLEWOOD 20 WOODLAWN 20 ENGLEWOOD 20 WOODLAWN 20 ENGLEWOOD 20 WOODLAWN 20 NEW CITY 20 WOODLAWN 20 ENGLEWOOD 20 ENGLEWOOD 20 ENGLEWOOD 20 ENGLEWOOD 20 ENGLEWOOD 20 ENGLEWOOD 20 WASHINGTON PARK | Partially Verified Partially Verified Verified Verified Unverified Unverified Verified Verified Verified Verified Verified Verified Verified Verified Verified Unverified | 9/20/1976 - 5/28/2004 - 6/16/2004 - 3/31/1978 - 1/14/2002 |
| 20-21-120-008-0000 20-21-122-013-0000 20-21-122-013-0000 20-21-114-041-0000 20-21-114-041-0000 20-21-113-002-0000 20-15-401-011-0000 20-16-317-030-0000 20-16-317-030-0000 20-08-417-032-0000 20-08-417-032-0000 20-08-417-032-0000 20-08-319-021-0000 20-23-106-029-0000 20-23-106-029-0000 20-23-106-029-0000 20-23-106-029-0000 20-23-106-029-0000 20-23-106-029-0000 20-15-113-018-0000 20-16-113-018-0000 20-16-217-001-0000 20-16-217-001-0000 20-16-217-001-0000 20-16-217-001-0000 20-16-217-001-0000 20-16-13-012-0000 20-15-13-016-0000 20-15-13-016-0000 20-15-13-016-0000 20-15-13-016-0000 20-15-13-016-0000 20-15-13-016-0000 20-15-13-016-0000 20-15-13-016-0000 20-15-13-016-0000 20-15-12-03-0000 20-15-12-03-0000 20-15-12-03-00000 20-15-12-03-00000 20-15-12-03-00000 20-15-12-03-00000 20-15-12-03-00000 20-15-12-03-00000 20-15-12-03-00000 20-15-12-03-00000 20-15-12-03-00000 20-15-12-03-00000 20-15-12-03-00000 | 6558 S STEWART AVE 6066 S STATE ST 420 W 65TH ST 6359 S NORMAL BLVD 6520 S CHAMPLAIN AVE 6035 S DR MARTIN LUTHER KING JR DR 6104 S STEWART AVE 6158 S INGLESIDE AVE 5322 S CARPENTER ST 5231 S CARPENTER ST 5231 S CARPENTER ST 6608 S RHODES AVE 5408 S LOOMIS BLVD 1433 E 65TH PL 6431 S ELIJS AVE 6419 S MARYLAND AVE 6349 S GREENWOOD AVE 6536 S INGLESIDE AVE 6310 S GREENWOOD AVE 6310 S GREENWOOD AVE 6315 S ELIS AVE 6310 S GREENWOOD AVE 6315 S FRAITS ST 5755 S STATE ST 5755 S STATE ST 5755 S STATE ST 5755 S STATE ST 5751 S PRAIRIE AVE 5829 S STEWART AVE 6138 S PRINCETON AVE 5830 S INDIANA AVE 6217 S INDIANA AVE 6217 S INDIANA AVE 6217 S INDIANA AVE 5828 S CALUMET AVE 58315 C CALUMET AVE 58315 C CALUMET AVE 58315 C CALUMET AVE 58315 C CALUMET AVE | Owned by City | | RT-4 C1-2 RT-4 RT-4 RT-4 RT-7 RT-5 RS-3 RM-5 RS-3 RS-3 RS-3 RT-4 RT-4 RT-4 RT-4 RT-4 RT-4 RT-5 RT-9 RT-9 RT-9 RT-9 RT-9 RT-9 RT-9 RT-9 | 20 ENGLEWOOD 20 WASHINGTON PARK 20 ENGLEWOOD 20 ENGLEWOOD 20 ENGLEWOOD 20 WOODLAWN 20 ENGLEWOOD 20 WOODLAWN 20 ENGLEWOOD 20 WOODLAWN 20 NEW CITY 20 NEW CITY 20 WOODLAWN 20 ENGLEWOOD 20 WASHINGTON PARK | Partially Verified Partially Verified Verified Verified Unverified Unverified Unverified Verified Unverified Unverifi | 9/20/1976 - 5/28/2004 - 6/16/2004 - 3/31/1978 - 1/14/2002 |
| 20-21-120-008-0000 20-21-122-019-0000 20-21-124-019-0000 20-21-114-041-0000 20-21-114-041-0000 20-21-113-002-0000 20-15-401-011-0000 20-15-401-011-0000 20-16-317-030-0000 20-18-308-07-0000 20-08-417-032-0000 20-08-417-032-0000 20-08-417-032-0000 20-23-20-011-0000 20-23-106-029-0000 20-23-106-029-0000 20-23-104-0000 20-23-104-0000 20-23-104-0000 20-23-104-0000 20-18-117-030-0000 20-18-117-030-0000 20-18-117-030-0000 20-18-117-030-0000 20-15-117-030-0000 20-15-117-030-0000 20-15-117-030-0000 20-15-117-030-0000 20-15-117-030-0000 20-15-117-030-0000 20-15-117-030-0000 20-15-117-030-0000 20-15-117-030-0000 20-15-117-030-0000 20-15-117-030-0000 20-15-117-030-0000 20-15-117-030-0000 20-15-117-030-0000 20-15-117-030-0000 20-15-112-030-0000 20-15-112-030-0000 20-15-112-030-0000 20-15-112-030-0000 20-15-112-030-0000 20-15-112-030-0000 20-15-112-030-0000 20-15-112-030-0000 20-15-112-030-0000 20-15-112-030-0000 20-15-112-030-0000 20-15-112-030-0000 20-15-112-030-0000 20-15-112-030-0000 20-15-112-030-0000 20-15-112-030-0000 20-15-112-030-0000 20-15-112-030-0000 20-15-112-030-0000 20-15-112-030-0000 20-15-112-030-0000 20-15-112-030-0000 20-15-112-030-0000 20-15-112-030-0000 20-15-112-030-0000 20-15-112-030-0000 20-15-112-030-0000 20-15-112-030-0000 20-15-112-030-0000 | 6558 S STEWART AVE 6066 S STATE ST 420 W 65TH ST 6359 S NORMAL BLVD 6520 S CHAMPLAIN AVE 6035 D R MARTIN LUTHER KING JR DR 6104 S STEWART AVE 6138 S INGLESIDE AVE 5322 S CARPENTER ST 5231 S CARPENTER ST 5231 S CARPENTER ST 6608 S HOODES AVE 5408 S LOOMIS BLVD 1433 E 65TH PL 6431 S ELLIS AVE 64419 S MARYLAND AVE 6349 S GREENWOOD AVE 6349 S GREENWOOD AVE 1134 E 63RD ST 1307 W 51ST ST 5751 S PRAIRIE AVE 5729 S LA SALLE ST 5801 S PRINCETON AVE 5529 S STEWART AVE 6138 S PRINCETON AVE 5529 S STEWART AVE 6138 S PRINCETON AVE 5529 S STEWART AVE 6125 S INDIANA AVE 6125 S INDIANA AVE 6125 S INDIANA AVE 5215 S CALUMET AVE 5812 S STATE ST 5612 S STATE ST | Owned by City | | RT-4 C1-2 RT-4 RT-4 RT-4 RT-5 RS-3 RM-5 RS-3 RS-3 RT-4 RM-5 RT-4 RM-5 RT-4 RT-4 RT-4 RT-4 RT-4 RT-4 RT-4 RT-4 | 20 ENGLEWOOD 20 WASHINGTON PARK 20 ENGLEWOOD 20 ENGLEWOOD 20 ENGLEWOOD 20 WOODLAWN 20 ENGLEWOOD 20 WOODLAWN 20 ENGLEWOOD 20 WOODLAWN 20 NEW CITY 20 WOODLAWN 20 ENGLEWOOD 20 WASHINGTON PARK | Partially Verified Partially Verified Verified Verified Inverified Unverified Unverified Verified Verified Verified Verified Verified Verified Verified Verified Unverified | 9/20/1976 - 5/28/2004 - 6/16/2004 - 3/31/1978 - 1/14/2002 |
| 20-21-120-008-0000 20-21-122-019-0000 20-21-124-019-0000 20-21-114-041-0000 20-21-114-041-0000 20-21-13-002-0000 20-15-401-011-0000 20-16-317-030-0000 20-16-317-030-0000 20-18-319-03000 20-08-417-032-0000 20-08-411-016-0000 20-22-226-018-0000 20-23-106-029-0000 20-23-106-029-0000 20-23-106-029-0000 20-23-106-039-0000 20-23-114-038-0000 20-23-106-039-0000 20-15-113-018-0000 20-16-213-011-0000 20-16-213-012-0000 20-16-213-012-0000 20-15-131-018-0000 20-15-131-018-0000 20-15-131-018-0000 20-15-131-018-0000 20-15-131-018-0000 20-15-131-018-0000 20-15-131-018-0000 20-15-131-018-0000 20-15-131-018-0000 20-15-131-018-0000 20-15-131-018-0000 20-15-131-018-0000 20-15-131-018-0000 20-15-131-018-0000 20-15-131-018-0000 20-15-131-018-0000 20-15-132-018-0000 20-15-132-018-0000 20-15-122-018-0000 20-15-123-018-0000 20-15-124-003-0000 20-15-124-003-0000 20-15-120-20000 20-15-120-200000 20-15-120-200000 20-15-120-200000 | 6558 S STEWART AVE 6066 S STATE ST 420 W 65TH ST 6359 S NORMAL BLVD 6520 S CHAMPLAIN AVE 6035 S DR MARTIN LUTHER KING JR DR 6104 S STEWART AVE 6158 S INGLESIDE AVE 5322 S CARPENTER ST 5231 S CARPENTER ST 6608 S R HODES AVE 5408 S LOOMIS BLVD 1433 E 65TH PL 6431 S ELIIS AVE 6419 S MARYLAND AVE 6349 S GREENWOOD AVE 6556 S INGLESIDE AVE 5310 S GREENWOOD AVE 6310 S S STATE ST 5755 S STATE ST 5755 S PARIBLE AVE 5729 S LA SALLE ST 5801 S PRINCETON AVE 5820 S STOWNAN AVE 6125 S INDIANA AVE 6217 S INDIANA AVE 6217 S INDIANA AVE 6217 S INDIANA AVE 5828 S CALUMET AVE 5842 S STATE ST 6249 S RHODES AVE 5533 S HALSTED ST | Owned by City | | RT-4 C1-2 RT-4 RT-4 RT-4 RT-4 RT-5 RS-3 RS-3 RS-3 RS-3 RT-4 RT-4 RT-4 RT-4 RT-4 RT-4 RT-2 PD 723 PD 723 PD 723 RS-3 RS-3 RS-3 RS-3 RS-3 RS-3 RS-3 RS- | 20 ENGLEWOOD 20 WASHINGTON PARK 20 ENGLEWOOD 20 ENGLEWOOD 20 ENGLEWOOD 20 WOODLAWN 20 WOODLAWN 20 ENGLEWOOD 20 WOODLAWN 20 NEW CITY 20 NEW CITY 20 WOODLAWN 20 NEW CITY 20 WOODLAWN 20 ENGLEWOOD 20 WASHINGTON PARK | Partially Verified Partially Verified Verified Verified Unverified Unverified Verified Verified Verified Verified Verified Verified Verified Verified Verified Unverified Unveri | 9/20/1976 - 5/28/2004 - 6/16/2004 - 3/31/1978 - 1/14/2002 |
| 20-21-120-008-0000 20-21-122-013-0000 20-21-122-013-0000 20-21-114-041-0000 20-21-114-041-0000 20-21-114-041-0000 20-15-401-011-0000 20-16-317-030-0000 20-18-401-011-0000 20-08-417-032-0000 20-08-417-032-0000 20-08-419-032-0000 20-23-106-029-0000 20-23-106-029-0000 20-23-106-029-0000 20-23-106-029-0000 20-23-106-029-0000 20-23-106-029-0000 20-23-106-029-0000 20-23-106-029-0000 20-15-113-018-0000 20-16-113-018-0000 20-16-113-018-0000 20-16-113-018-0000 20-16-113-018-0000 20-16-113-018-0000 20-16-113-018-0000 20-16-113-018-0000 20-16-113-018-0000 20-16-113-018-0000 20-16-113-018-0000 20-16-113-018-0000 20-16-113-018-0000 20-16-113-018-0000 20-16-113-018-0000 20-16-113-018-0000 20-16-113-018-0000 20-16-113-018-0000 20-16-113-018-0000 20-16-113-018-0000 20-16-113-018-0000 20-16-113-018-0000 20-16-113-018-0000 20-16-113-018-0000 20-16-113-018-0000 20-16-113-018-0000 20-16-113-018-0000 20-16-113-018-0000 | 6558 S STEWART AVE 6066 S STATE ST 420 W 65TH ST 6359 S NORMAL BLVD 6520 S CHAMPLAIN AVE 6035 S DR MARTIN LUTHER KING JR DR 6104 S STEWART AVE 6158 S INGLESIDE AVE 5322 S CARPENTER ST 5231 S CARPENTER ST 5231 S CARPENTER ST 6608 S RHODES AVE 5408 S LOOMIS BLVD 1433 E 65TH PL 6431 S ELILS AVE 6419 S MARYLAND AVE 6349 S GREENWOOD AVE 6536 S INGLESIDE AVE 6310 S GREENWOOD AVE 134 E 63RD ST 1307 W 513T ST 5755 S STATE ST 5755 S STATE ST 5755 S STATE ST 5751 S PRAIRIE AVE 529 S STEWART AVE 6318 S PRINCETON AVE 529 S STEWART AVE 6318 S PRINCETON AVE 530 S INDIANA AVE 6217 S INDIANA AVE 6227 S INDIANA AVE 5282 S CALUMET AVE 5842 S STATE ST 6249 S RHODES AVE 5333 S HALSTO ST 5035 S ASHLAND AVE | Owned by City | | RT-4 C1-2 RT-4 RT-4 RT-4 RT-5 RS-3 RM-5 RS-3 RS-3 RT-4 RT-4 RT-4 RT-4 RT-4 RT-4 RT-2 B1-2 B1-2 B3-2 B3-3 RS-3 RS-3 RS-3 RS-3 RS-3 RS-3 RS-3 R | 20 ENGLEWOOD 20 WASHINGTON PARK 20 ENGLEWOOD 20 ENGLEWOOD 20 ENGLEWOOD 20 WOODLAWN 20 ENGLEWOOD 20 WOODLAWN 20 ENGLEWOOD 20 WOODLAWN 20 NEW CITY 20 NEW CITY 20 WOODLAWN 20 WASHINGTON PARK 20 | Partially Verified Partially Verified Verified Verified Inverified Unverified Unverified Unverified Verified Verified Verified Verified Verified Verified Verified Verified Unverified | 9/20/1976 - 5/28/2004 - 6/16/2004 - 3/31/1978 - 1/14/2002 |
| 20-21-120-008-0000 20-21-120-018-0000 20-21-121-019-0000 20-21-114-041-0000 20-21-114-041-0000 20-21-13-002-0000 20-15-401-011-0000 20-16-317-030-0000 20-16-317-030-0000 20-08-417-032-0000 20-08-411-016-0000 20-22-226-018-0000 20-08-319-021-0000 20-23-106-029-0000 20-23-106-029-0000 20-23-108-0000 20-23-108-0000 20-23-108-0000 20-23-108-0000 20-23-108-0000 20-23-108-0000 20-23-108-0000 20-23-108-0000 20-18-117-031-0000 20-18-117-031-0000 20-18-117-031-0000 20-18-131-031-0000 20-18-131-031-0000 20-18-131-031-0000 20-18-131-031-0000 20-18-131-031-0000 20-18-131-031-0000 20-18-131-031-0000 20-18-131-031-0000 20-18-131-031-0000 20-18-131-031-0000 20-18-131-031-0000 20-18-131-031-0000 20-18-131-031-0000 20-18-131-031-0000 20-18-131-031-0000 20-18-131-031-0000 20-18-131-031-0000 20-18-131-031-0000 20-18-131-031-0000 20-18-141-030000 20-18-141-030000 20-18-141-030000 20-18-141-030000 20-18-141-030000 20-18-141-030000 20-18-141-030000 20-18-141-030000 20-18-141-030000 20-18-141-030000 20-18-141-030000 20-18-141-030000 | 6558 S STEWART AVE 6066 S STATE ST 420 W 65TH ST 6359 S NORMAL BLVD 6520 S CHAMPLAIN AVE 6035 D R MARTIN LUTHER KING JR DR 6104 S STEWART AVE 6138 S INGLESIDE AVE 5322 S CARPENTER ST 5231 S CARPENTER ST 5231 S CARPENTER ST 6608 S RHODES AVE 5408 S LOOMIS BLVD 1433 E 65TH PL 6431 S ELLIS AVE 64419 S MARYLAND AVE 6349 S GREENWOOD AVE 6349 S GREENWOOD AVE 1134 E 63RD ST 1307 W 51ST ST 5751 S PRAIRIE AVE 5751 S PRAIRIE AVE 5729 S LA SALLE ST 5801 S PRINCETON AVE 5529 S STEWART AVE 6138 S PRINCETON AVE 5529 S STEWART AVE 6125 S INDIANA AVE 6125 S INDIANA AVE 6217 S INDIANA AVE 5815 S CALUMET AVE 5842 S CALUMET AVE 5832 S RHODES AVE 5533 S HALSTED ST 5635 S A SALLET ST 66249 S RHODES AVE 5533 S HALSTED ST 5635 S A SHALSTED ST | Owned by City | | RT-4 C1-2 RT-4 RT-4 RT-4 RT-5 RS-3 RM-5 RS-3 RS-3 RT-4 RM-5 RT-4 RM-5 RT-4 RT-4 RT-4 RT-4 RT-4 RT-4 RT-4 RT-5 RS-3 RS-3 RS-3 RS-3 RS-3 RS-3 RS-3 RS-3 | 20 ENGLEWOOD 20 WASHINGTON PARK 20 ENGLEWOOD 20 ENGLEWOOD 20 ENGLEWOOD 20 WOODLAWN 20 ENGLEWOOD 20 WOODLAWN 20 ENGLEWOOD 20 WOODLAWN 20 ENGLEWOOD 20 WOODLAWN 20 ENGLEWOOD 20 WASHINGTON PARK 20 WASHINGTON | Partially Verified Partially Verified Verified Verified Inverified Unverified Unverified Verified Verified Verified Verified Verified Verified Verified Verified Unverified | 9/20/1976 - 5/28/2004 - 6/16/2004 - 3/31/1978 - 1/14/2002 |
| 20-21-120-008-0000 20-21-122-013-0000 20-21-122-013-0000 20-21-114-041-0000 20-21-114-041-0000 20-21-114-041-0000 20-15-401-011-0000 20-16-317-030-0000 20-18-401-011-0000 20-08-417-032-0000 20-08-417-032-0000 20-08-419-032-0000 20-23-106-029-0000 20-23-106-029-0000 20-23-106-029-0000 20-23-106-029-0000 20-23-106-029-0000 20-23-106-029-0000 20-23-106-029-0000 20-23-106-029-0000 20-15-113-018-0000 20-16-113-018-0000 20-16-113-018-0000 20-16-113-018-0000 20-16-113-018-0000 20-16-113-018-0000 20-16-113-018-0000 20-16-113-018-0000 20-16-113-018-0000 20-16-113-018-0000 20-16-113-018-0000 20-16-113-018-0000 20-16-113-018-0000 20-16-113-018-0000 20-16-113-018-0000 20-16-113-018-0000 20-16-113-018-0000 20-16-113-018-0000 20-16-113-018-0000 20-16-113-018-0000 20-16-113-018-0000 20-16-113-018-0000 20-16-113-018-0000 20-16-113-018-0000 20-16-113-018-0000 20-16-113-018-0000 20-16-113-018-0000 20-16-113-018-0000 | 6558 S STEWART AVE 6066 S STATE ST 420 W 65TH ST 6359 S NORMAL BLVD 6520 S CHAMPLAIN AVE 6035 S DR MARTIN LUTHER KING JR DR 6104 S STEWART AVE 6158 S INGLESIDE AVE 5322 S CARPENTER ST 5231 S CARPENTER ST 5231 S CARPENTER ST 6608 S RHODES AVE 5408 S LOOMIS BLVD 1433 E 65TH PL 6431 S ELILS AVE 6419 S MARYLAND AVE 6349 S GREENWOOD AVE 6536 S INGLESIDE AVE 6310 S GREENWOOD AVE 134 E 63RD ST 1307 W 513T ST 5755 S STATE ST 5755 S STATE ST 5755 S STATE ST 5751 S PRAIRIE AVE 529 S STEWART AVE 6318 S PRINCETON AVE 529 S STEWART AVE 6318 S PRINCETON AVE 530 S INDIANA AVE 6217 S INDIANA AVE 6227 S INDIANA AVE 5282 S CALUMET AVE 5842 S STATE ST 6249 S RHODES AVE 5333 S HALSTO ST 5035 S ASHLAND AVE | Owned by City | | RT-4 C1-2 RT-4 RT-4 RT-4 RT-5 RS-3 RM-5 RS-3 RS-3 RT-4 RT-4 RT-4 RT-4 RT-4 RT-4 RT-2 B1-2 B1-2 B3-2 B3-3 RS-3 RS-3 RS-3 RS-3 RS-3 RS-3 RS-3 R | 20 ENGLEWOOD 20 WASHINGTON PARK 20 ENGLEWOOD 20 ENGLEWOOD 20 ENGLEWOOD 20 WOODLAWN 20 ENGLEWOOD 20 WOODLAWN 20 ENGLEWOOD 20 WOODLAWN 20 NEW CITY 20 NEW CITY 20 WOODLAWN 20 WASHINGTON PARK 20 | Partially Verified Partially Verified Verified Verified Inverified Unverified Unverified Unverified Verified Verified Verified Verified Verified Verified Verified Verified Unverified | 9/20/1976 - 5/28/2004 - 6/16/2004 - 3/31/1978 - 1/14/2002 |
| 20-21-120-008-0000 20-21-122-019-0000 20-21-124-019-0000 20-21-114-041-0000 20-21-114-041-0000 20-21-13-002-0000 20-15-401-011-0000 20-16-317-030-0000 20-18-319-03000 20-08-417-032-0000 20-08-417-032-0000 20-08-124-032-0000 20-08-125-032-0000 20-23-106-0000 20-23-106-002-0000 20-23-106-002-0000 20-23-106-002-0000 20-23-106-002-0000 20-23-106-002-0000 20-23-106-002-0000 20-23-106-039-0000 20-15-113-018-0000 20-16-213-012-0000 20-16-213-012-0000 20-16-213-012-0000 20-16-213-012-0000 20-16-213-012-0000 20-16-213-012-0000 20-16-213-012-0000 20-16-213-012-0000 20-16-121-012-0000 20-16-121-012-0000 20-16-121-012-0000 20-16-123-016-0000 20-15-131-016-0000 20-16-212-013-0000 20-16-212-013-0000 20-16-212-013-0000 20-16-210-010-0000 20-16-210-010-0000 20-16-210-010-0000 20-16-210-010-0000 20-16-210-010-0000 20-16-210-010-0000 20-16-210-010-0000 20-16-210-010-0000 20-16-210-010-0000 20-08-125-017-0000 20-08-125-017-0000 20-08-125-017-0000 20-08-125-017-0000 20-08-125-017-0000 20-08-125-017-0000 | 6558 S STEWART AVE 6066 S STATE ST 420 W 65TH ST 6359 S NORMAL BLVD 6520 S CHAMPLAIN AVE 6035 S DR MARTIN LUTHER KING JR DR 6104 S STEWART AVE 6158 S INGLESIDE AVE 5322 S CARPENTER ST 5231 S CARPENTER ST 6608 S RHODES AVE 5408 S LOOMIS BLVD 1433 E 65TH PL 6431 S ELILS AVE 6419 S MARYLAND AVE 6349 S GREENWOOD AVE 6536 S INGLESIDE AVE 5310 S GREENWOOD AVE 6310 S S STATE ST 5755 S STATE ST 5755 S STATE ST 5751 S PRAIRIE AVE 5729 S LA SALLE ST 5801 S PRINCETON AVE 5820 S CALUMET AVE 5828 S CALUMET AVE 5828 S CALUMET AVE 5824 S STATE ST 6249 S RHODES AVE 5833 S HALSTED ST 5035 S ASHLAND AVE 5041 S JUSTINE ST 1520 W 515T ST | Owned by City | | RT-4 C1-2 RT-4 RT-4 RT-4 RT-4 RT-5 RS-3 RS-3 RS-3 RS-3 RT-4 RT-4 RT-4 RT-4 RT-4 RT-2 B1-2 B3-2 B3-2 B3-3 RS-3 RS-3 RS-3 RS-3 RS-3 RS-3 RS-3 R | 20 ENGLEWOOD 20 WASHINGTON PARK 20 ENGLEWOOD 20 ENGLEWOOD 20 ENGLEWOOD 20 WOODLAWN 20 WOODLAWN 20 ENGLEWOOD 20 WOODLAWN 20 NEW CITY 20 NEW CITY 20 WOODLAWN 20 OODLAWN 20 WOODLAWN 20 ENGLEWOOD 20 ENGLEWOOD 20 ENGLEWOOD 20 ENGLEWOOD 20 ENGLEWOOD 20 ENGLEWOOD 20 WASHINGTON PARK 20 WOODLAWN 20 ENGLEWOOD 20 NEW CITY 20 NEW CITY 20 NEW CITY | Partially Verified Partially Verified Verified Verified Unverified Unverified Unverified Verified Verified Verified Verified Verified Verified Verified Unverified | 9/20/1976 - 5/28/2004 - 6/16/2004 - 3/31/1978 - 1/14/2002 |
| 20-21-120-008-0000 20-21-122-013-0000 20-12-122-013-0000 20-12-114-041-0000 20-21-114-041-0000 20-12-114-041-0000 20-13-401-011-0000 20-16-317-030-0000 20-18-401-011-0000 20-08-417-032-0000 20-08-417-032-0000 20-08-319-021-0000 20-23-220-011-0000 20-23-106-029-0000 20-23-106-029-0000 20-23-106-029-0000 20-23-106-029-0000 20-23-106-029-0000 20-23-106-029-0000 20-15-113-018-0000 20-16-117-011-0000 20-16-1217-011-0000 20-16-1217-011-0000 20-16-1217-011-0000 20-16-13-113-018-0000 20-15-13-115-016-0000 20-15-131-018-0000 20-15-131-018-0000 20-15-131-018-0000 20-15-131-018-0000 20-15-131-018-0000 20-15-131-018-0000 20-15-131-018-0000 20-15-131-018-0000 20-16-1217-011-0000 20-16-1217-011-0000 20-16-1217-011-0000 20-16-1218-011-0000 20-15-134-018-0000 20-15-134-018-0000 20-15-149-027-0000 20-16-149-027-0000 20-08-125-017-0000 20-08-125-017-0000 20-08-125-017-0000 20-08-125-017-0000 | 6558 S STEWART AVE 6066 S STATE ST 420 W 65TH ST 6359 S NORMAL BLVD 6520 S CHAMPLAIN AVE 6035 S DR MARTIN LUTHER KING JR DR 6104 S STEWART AVE 6158 S INGLESIDE AVE 5322 S CARPENTER ST 5231 S CARPENTER ST 5231 S CARPENTER ST 6608 S RHODES AVE 5408 S LOOMIS BLVD 1433 E 65TH PL 6431 S ELLIS AVE 6419 S MARYLAND AVE 6349 S GREENWOOD AVE 6349 S GREENWOOD AVE 6341 S GREENWOOD AVE 1134 E 63RD ST 1307 W 515T ST 5755 S STATE ST 5755 S STATE ST 5751 S PRAIRIE AVE 529 S S TEWART AVE 6138 S PRINCETON AVE 529 S STEWART AVE 6138 S PRINCETON AVE 529 S STEWART AVE 6125 S INDIANA AVE 6127 S INDIANA AVE 6217 S INDIANA AVE 5828 S CALUMET AVE 5828 S CALUMET AVE 5828 S CALUMET AVE 5829 S RHODES AVE 5335 S HALSTED ST 5035 S ASHLAND AVE 5041 S JUSTINE ST 5053 S ASHLAND AVE 5041 S JUSTINE ST 1520 W 51ST ST 1428 W 50TH ST | Owned by City | | RT-4 C1-2 RT-4 RT-4 RT-4 RT-4 RT-5 RS-3 RM-5 RS-3 RT-4 RT-4 RT-4 RT-4 RT-4 RT-4 RT-2 B1-2 B1-2 B3-2 B1-2 B3-3 RS-3 RS-3 RS-3 RS-3 RS-3 RS-3 RS-3 R | 20 ENGLEWOOD 20 WASHINGTON PARK 20 ENGLEWOOD 20 ENGLEWOOD 20 ENGLEWOOD 20 WOODLAWN 20 ENGLEWOOD 20 WOODLAWN 20 ENGLEWOOD 20 WOODLAWN 20 ENGLEWOOD 20 WOODLAWN 20 WASHINGTON PARK 20 | Partially Verified Partially Verified Verified Verified Unverified Unverified Unverified Verified Unverified | 9/20/1976 - 5/28/2004 - 6/16/2004 - 3/31/1978 - 1/14/2002 |

| 20-08-307-006-0000 | 1209 W 51ST ST | Owned by City - | B3-2 | 20 NEW CITY | Unverified | - |
|---------------------------------------------------------------------------------------------------------------------------------------------------------------------------------------------------------------------------------------|----------------------------------------------------------------------------------------------------------------------------------------------------------------------------------------------------------------------------|-----------------------------------------------------------------------------------------------------------------------------------------------------------------------------------------------------------------------------------------------|--------------------------------------------------------------------------------------|--------------------------------------------------------------------------------------------------------------------------------------------------------------------------------|------------------------------------------------------------------------------------------------------------------------------------------------|--------------|
| 20-08-131-039-0000 | 1218 W 51ST ST | Owned by City - | B3-2 | 20 NEW CITY | Unverified | - |
| 20-08-417-010-0000 | 5321 S ABERDEEN ST | Owned by City - | RS-3 | 20 NEW CITY | Unverified | - |
| 20-15-310-024-0000 20-08-115-001-0000 | 6030 S CALUMET AVE 4801 S ELIZABETH ST | Owned by City - | RM-5 RS-3 | 20 WASHINGTON PARK 20 NEW CITY | Unverified Unverified | - |
| 20-08-115-042-0000 | 4842 S RACINE AVE | Owned by City - Owned by City - | RS-3 | 20 NEW CITY | Unverified | - |
| 20-08-113-042-0000 | 5410 S LOOMIS BLVD | Owned by City - Owned by City - | RT-4 | 20 NEW CITY | Unverified | |
| 20-08-420-010-0000 | 831 W 53RD ST | Owned by City - | RS-3 | 20 NEW CITY | Unverified | _ |
| 20-08-127-039-0000 | 1420 W 51ST ST | Owned by City - | B3-2 | 20 NEW CITY | Unverified | _ |
| 20-08-210-002-0000 | 1058 W 50TH ST | Owned by City - | M1-2 | 20 NEW CITY | Unverified | - |
| 20-08-214-015-0000 | 5039 S RACINE AVE | Owned by City - | RS-3 | 20 NEW CITY | Unverified | |
| 20-08-128-006-0000 | 5015 S LOOMIS BLVD | Owned by City - | RS-3 | 20 NEW CITY | Unverified | |
| 20-08-128-008-0000 | 5019 S LOOMIS BLVD | Owned by City - | RS-3 | 20 NEW CITY | Unverified | - |
| 20-08-426-034-0000 | 1000 W GARFIELD BLVD | Owned by City - | RS-3 | 20 NEW CITY | Unverified | - |
| 20-08-428-014-0000 | 927 W 54TH ST | Owned by City - | RS-3 | 20 NEW CITY | Unverified | - |
| 20-15-107-001-0000 | 5601 S STATE ST | Owned by City - | B1-2 | 20 WASHINGTON PARK | Unverified | |
| 20-08-401-027-0000 | 5106 S ABERDEEN ST | Owned by City - | B3-2 | 20 NEW CITY | Unverified | - |
| 20-08-217-041-0000 | 1014 W 51ST ST | Owned by City - | B3-2 | 20 NEW CITY | Unverified | - |
| 20-08-402-041-0000 | 5148 S CARPENTER ST | Owned by City - | RS-3 B3-2 | 20 NEW CITY | Unverified | - |
| 20-08-128-037-0000 20-09-316-020-0000 | 1358 W 51ST ST 5349 S HALSTED ST | Owned by City - Owned by City - | C1-2 | 20 NEW CITY 20 NEW CITY | Unverified Unverified | - |
| 20-15-302-003-0000 | 5921 S MICHIGAN AVE | Owned by City - | RM-5 | 20 WASHINGTON PARK | Unverified | |
| 20-08-129-027-0000 | 5018 S THROOP ST | Owned by City - | RS-3 | 20 NEW CITY | Unverified | _ |
| 20-15-304-023-0000 | 5908 S CALUMET AVE | Owned by City - | RM-5 | 20 WASHINGTON PARK | Unverified | _ |
| 20-15-307-002-0000 | 6009 S WABASH AVE | Owned by City - | RT-4 | 20 WASHINGTON PARK | Unverified | |
| 20-09-300-016-0000 | 5141 S HALSTED ST | Owned by City - | C1-2 | 20 NEW CITY | Unverified | |
| 20-22-203-001-0000 | 533 E 63RD ST | Owned by City - | B3-3 | 20 WOODLAWN | Unverified | - |
| 20-22-206-028-0000 | 6336 S EVANS AVE | Owned by City - | RT-4 | 20 WOODLAWN | Unverified | - |
| 20-22-213-006-0000 | 6419 S CHAMPLAIN AVE | Owned by City - | RT-4 | 20 WOODLAWN | Unverified | |
| 20-22-213-008-0000 | 6423 S CHAMPLAIN AVE | Owned by City - | RT-4 | 20 WOODLAWN | Unverified | - |
| 20-22-219-023-0000 | 6557 S RHODES AVE | Owned by City - | RT-4 | 20 WOODLAWN | Unverified | - |
| 20-22-222-024-0000 | 6502 S EVANS AVE | Owned by City - | RT-4 | 20 WOODLAWN | Unverified | - |
| 20-22-205-005-0000 | 651 E 63RD ST 512 E 63RD ST | Owned by City - | B3-3 B3-3 | 20 WOODLAWN 20 WOODLAWN | Unverified Unverified | - |
| 20-15-418-033-0000 20-14-311-034-0000 | 1120 E 62ND ST | Owned by City - | RM-5 | 20 WOODLAWN 20 WOODLAWN | Unverified | - |
| 20-14-311-034-0000 | 1419 E 62ND PL | Owned by City - Owned by City Y | B3-3 | 20 WOODLAWN | Unverified | |
| 20-15-312-034-0000 | 6156 S WABASH AVE | Owned by City - | M1-2 | 20 WASHINGTON PARK | Unverified | |
| 20-22-229-041-0000 | 650 E 67TH ST | Owned by City - | B3-2 | 20 WOODLAWN | Unverified | _ |
| 20-16-302-033-0000 | 5932 S STEWART AVE | Owned by City - | RS-3 | 20 ENGLEWOOD | Unverified | - |
| 20-16-303-001-0000 | 525 W 59TH ST | Owned by City - | B3-1 | 20 ENGLEWOOD | Unverified | |
| 20-16-311-003-0000 | 541 W 60TH ST | Owned by City - | RS-3 | 20 ENGLEWOOD | Unverified | |
| 20-22-220-007-0000 | 6523 S ST LAWRENCE AVE | Owned by City - | RT-4 | 20 WOODLAWN | Unverified | |
| 20-21-114-016-0000 | 6447 S EGGLESTON AVE | Owned by City - | RT-4 | 20 ENGLEWOOD | Unverified | - |
| 20-21-113-037-0000 | 453 W 64TH ST | Owned by City - | RT-4 | 20 ENGLEWOOD | Unverified | - |
| 20-21-105-012-0000 | 6339 S PARNELL AVE | Owned by City - | RT-4 | 20 ENGLEWOOD | Unverified | - |
| 20-21-105-029-0000 | 6326 S NORMAL BLVD | Owned by City - | RT-4 | 20 ENGLEWOOD | Unverified | |
| 20-16-317-035-0000 | 6122 S STEWART AVE | Owned by City - | RS-3 | 20 ENGLEWOOD | Unverified | - |
| 20-15-304-016-0000 | 5957 S PRAIRIE AVE | Owned by City - | RM-5 | 20 WASHINGTON PARK | Verified | 12/4/2000 - |
| 20-16-101-077-0000 | 717 W GARFIELD BLVD | Owned by City - | RT-4 | 20 ENGLEWOOD | Verified | 3/10/1986 - |
| 20-08-430-014-0000 | 5438 S HALSTED ST 1429 E 65TH PL | Owned by City - Owned by City - | B3-2 RM-5 | 20 NEW CITY 20 WOODLAWN | Verified Partially Verified | 11/18/2004 - |
| 20-23-220-009-0000 20-23-103-018-0000 | 6441 S MARYLAND AVE | Owned by City - Owned by City - | RT-4 | 20 WOODLAWN 20 WOODLAWN | Partially Verified | |
| 20-23-103-018-0000 | 6413 S MARYLAND AVE | Owned by City - | RT-4 | 20 WOODLAWN | Partially Verified | |
| 20-23-105-053-0000 | 6364 S ELLIS AVE | Owned by City - | RT-4 | 20 WOODLAWN | Partially Verified | |
| 20-23-104-016-0000 | 6359 S DREXEL AVE | Owned by City - | RT-4 | 20 WOODLAWN | Partially Verified | _ |
| 20-23-101-020-0000 | 845 E 64TH ST | Owned by City - | RT-4 | 20 WOODLAWN | Partially Verified | _ |
| 20-23-100-014-0000 | 6340 S MARYLAND AVE | Owned by City - | RM-5 | 20 WOODLAWN | Partially Verified | _ |
| 20-23-101-003-0000 | 6301 S MARYLAND AVE | Owned by City - | B3-3 | 20 WOODLAWN | Partially Verified | |
| 20-16-314-010-0000 | 425 W 60TH PL | Owned by City - | RS-3 | 20 ENGLEWOOD | Partially Verified | |
| 20-16-304-021-0000 | 5953 S PARNELL AVE | Owned by City - | RS-3 | 20 ENGLEWOOD | Partially Verified | - |
| 20-08-305-003-0000 | 1317 W 51ST ST | Owned by City - | B3-2 | 20 NEW CITY | Verified | 10/15/1996 - |
| 20-21-122-010-0000 | 414 W 66TH ST | Owned by City - | RT-4 | 20 ENGLEWOOD | Partially Verified | - |
| 20-21-112-033-0000 | 6442 S NORMAL BLVD | Owned by City - | RT-4 | 20 ENGLEWOOD | Partially Verified | - |
| 20-16-323-017-0000 | 6210 S STEWART AVE | Owned by City - | RS-3 | 20 ENGLEWOOD | Partially Verified | - |
| 20-17-423-059-0000 20-09-309-008-0000 | 805 W 63RD ST 5219 S EMERALD AVE | Owned by City - | C1-2 RS-3 | 20 ENGLEWOOD 20 NEW CITY | Partially Verified Verified | 3/31/1998 - |
| 20-16-317-031-0000 | 6110 S STEWART AVE | Owned by City - Owned by City - | RS-3 | 20 NEW CITY 20 ENGLEWOOD | Partially Verified | 3/31/1998 - |
| 20-16-313-025-0000 | 534 W 61ST ST | Owned by City - | RS-3 | 20 ENGLEWOOD 20 ENGLEWOOD | Partially Verified | |
| 20-22-104-032-0000 | 6642 S WABASH AVE | Owned by City - | RS-3 | 20 GREATER GRAND CROSSING | Verified | 12/11/1999 - |
| 20-08-403-012-0000 | 5117 S CARPENTER ST | Owned by City - | RS-3 | 20 NEW CITY | Verified | 10/19/2004 - |
| 20-16-212-014-0000 | 5710 S LA SALLE ST | Owned by City - | RS-3 | 20 ENGLEWOOD | Verified | 4/23/1987 - |
| 20-08-213-038-0000 | 4942 S HALSTED ST | Owned by City - | M2-2 | 20 NEW CITY | Verified | 12/28/1997 - |
| 20-23-218-008-0000 | 1428 E 65TH PL | Owned by City - | RM-5 | 20 WOODLAWN | Unverified | - |
| 20-23-110-032-0000 | 6442 S MINERVA AVE | Owned by City - | RT-4 | 20 WOODLAWN | Unverified | |
| 20-23-105-001-0000 | 935 E 63RD ST | Owned by City - | PD 723 | 20 WOODLAWN | Unverified | - |
| 20-14-317-031-0000 | 1100 E 63RD ST | Owned by City - | PD 723 | 20 WOODLAWN | Unverified | - |
| 20-14-317-011-0000 | 6243 S GREENWOOD AVE | Owned by City - | RM-5 | 20 WOODLAWN | Unverified | - |
| 20-15-113-029-0000 | 5732 S WABASH AVE | Owned by City - | RT-4 | 20 WASHINGTON PARK | Unverified Unverified | - |
| 20-15-115-030-0000 20-15-118-005-0000 | 5744 S INDIANA AVE 5721 S CALUMET AVE | Owned by City - Owned by City - | RM-5 RM-5 | 20 WASHINGTON PARK 20 WASHINGTON PARK | Unverified | |
| 20-15-403-026-0000 | 6034 S RHODES AVE | Owned by City - | RM-5 | 20 WOODLAWN | Unverified | _ |
| 20-15-404-008-0000 | 6021 S RHODES AVE | Owned by City - | RM-5 | 20 WOODLAWN | Unverified | - |
| 20-16-402-025-0000 | 318 W 60TH ST | Owned by City - | RS-3 | 20 ENGLEWOOD | Unverified | |
| 20-16-405-016-0000 | 5931 S LA SALLE ST | Owned by City - | RS-3 | 20 ENGLEWOOD | Unverified | - |
| 20-16-407-019-0000 | 328 W 60TH PL | Owned by City - | RS-3 | 20 ENGLEWOOD | Unverified | - |
| 20-15-416-026-0000 | 6246 S VERNON AVE | Owned by City - | B3-3 | 20 WOODLAWN | Unverified | - |
| 20-16-112-028-0000 | 5724 S EMERALD AVE | Owned by City - | RS-3 | 20 ENGLEWOOD | Unverified | - |
| 20-16-114-011-0000 | | Owned by City - | RS-3 | 20 ENGLEWOOD | Verified | 12/7/1995 - |
| | 5725 S UNION AVE | | | 20 NEW CITY | Verified | 5/23/1957 - |
| 20-08-101-055-0000 | 5725 S UNION AVE 1511 W 47TH ST | Owned by City - | B3-2 | 20 NEW CITY | | |
| 20-08-101-055-0000 20-08-121-044-0000 | 5725 S UNION AVE 1511 W 47TH ST 4948 S LOOMIS BLVD | Owned by City - Owned by City - | RT-4 | 20 NEW CITY | Unverified | - |
| 20-08-101-055-0000 20-08-121-044-0000 20-08-430-012-0000 | 5725 S UNION AVE 1511 W 47TH ST 4948 S LOOMIS BLVD 5434 S HALSTED ST | Owned by City - Owned by City - Owned by City - | RT-4 B3-2 | 20 NEW CITY | Unverified | |
| 20-08-101-055-0000 20-08-121-044-0000 20-08-430-012-0000 20-15-110-025-0000 | 5725 S UNION AVE 1511 W 47TH ST 4948 S LOOMIS BLVD 5434 S HALSTED ST 5652 S PRAIRIE AVE | Owned by City - Owned by City - Owned by City - Owned by City - | RT-4 B3-2 RM-5 | 20 NEW CITY 20 WASHINGTON PARK | Unverified Unverified | |
| 20-08-101-055-0000 20-08-121-044-0000 20-08-430-012-0000 20-15-110-025-0000 20-08-107-027-0000 | 5725 S UNION AVE 1511 W 47TH ST 4948 S LOOMIS BLVD 5434 S HALSTED ST 5652 S PRAIRIE AVE 4741 S ELIZABETH ST | Owned by City - | RT-4 B3-2 RM-5 RS-3 | 20 NEW CITY 20 WASHINGTON PARK 20 NEW CITY | Unverified Unverified Unverified | |
| 20-08-101-055-0000 20-08-121-044-0000 20-08-430-012-0000 20-15-110-025-0000 20-08-107-027-0000 20-08-414-024-0000 | 5725 S UNION AVE 1511 W 47TH ST 4948 S LOOMIS BLVD 5434 S HALSTED ST 5652 S PRAIRIE AVE | Owned by City - | RT-4 B3-2 RM-5 | 20 NEW CITY 20 WASHINGTON PARK 20 NEW CITY 20 NEW CITY | Unverified Unverified | |
| 20-08-101-055-0000 20-08-121-044-0000 20-08-430-012-0000 20-15-110-025-0000 20-08-107-027-0000 | 5725 S UNION AVE 1511 W 47TH ST 4948 S LOOMIS BLVD 5434 S HALSTED ST 5652 S PRAIRIE AVE 4741 S ELIZABETH ST 5218 S GREEN ST | Owned by City - | RT-4 B3-2 RM-5 RS-3 RS-3 | 20 NEW CITY 20 WASHINGTON PARK 20 NEW CITY | Unverified Unverified Unverified Unverified | |
| 20-08-101-055-0000 20-08-121-044-0000 20-08-430-0112-0000 20-15-110-025-0000 20-08-107-027-0000 20-08-414-024-0000 20-08-414-0000 | 5725 S UNION AVE 1511 W 47TH ST 4948 S LOOMIS BLVD 5434 S HALSTED ST 5652 S PRAIRIE AVE 4741 S ELIZABETH ST 5218 S GREEN ST 4844 S RACINE AVE | Owned by City - | RT-4 B3-2 RM-5 RS-3 RS-3 RS-3 | 20 NEW CITY 20 WASHINGTON PARK 20 NEW CITY 20 NEW CITY 20 NEW CITY | Unverified Unverified Unverified Unverified Unverified | |
| 20-08-101-055-0000 20-08-121-044-0000 20-08-430-012-0000 20-15-110-025-0000 20-08-107-027-0000 20-08-414-024-0000 20-08-115-043-0000 20-08-115-043-0000 | 5725 S UNION AVE 1511 W 47TH ST 4948 S LOOMIS BLVD 5434 S HALSTED ST 5652 S PRAIRIE AVE 4741 S ELIZABETH ST 5218 S GREEN ST 4844 S RACINE AVE 5430 S BISHOP ST | Owned by City - | RT-4 B3-2 RM-5 RS-3 RS-3 RS-3 RS-3 | 20 NEW CITY 20 WASHINGTON PARK 20 NEW CITY 20 NEW CITY 20 NEW CITY 20 NEW CITY | Unverified Unverified Unverified Unverified Unverified Unverified | |
| 20-08-101-055-0000 20-08-121-044-0000 20-08-430-012-0000 20-15-110-025-0000 20-08-107-027-0000 20-08-414-024-0000 20-08-115-043-0000 20-08-318-027-0000 20-08-20-005-00000 20-08-20-005-00000 20-08-128-030-00000 20-08-128-030-00000 | 5725 S UNION AVE 1511 W 47TH ST 4948 S LOOMIS BLVD 5434 S HALSTED ST 5652 S PRAIRIE AVE 4741 S ELIZABETH ST 5218 S GREEN ST 4844 S RACINE AVE 5430 S BISHOP ST 843 W 53RD ST 5359 S MORGAN ST 5022 S ADA ST | Owned by City | RT-4 B3-2 RM-5 RS-3 RS-3 RS-3 RS-3 RS-3 RS-3 | 20 NEW CITY 20 WASHINGTON PARK 20 NEW CITY | Unverified | |
| 20-08-101-055-0000 20-08-121-044-0000 20-08-430-012-0000 20-15-110-025-0000 20-08-107-027-0000 20-08-115-043-0000 20-08-318-027-0000 20-08-421-010-0000 20-08-421-010-0000 20-08-125-021-00000 20-08-125-021-00000 | 5725 S UNION AVE 1511 W 47TH ST 4948 S LOOMIS BLVD 5434 S HALSTED ST 5652 S PRAIRIE AVE 4741 S ELIZABETH ST 5218 S GREEN ST 4844 S RACINE AVE 5430 S BISHOP ST 843 W 53RD ST 5359 S MORGAN ST 5022 S ADA ST 1128 W 51ST ST | Owned by City | RT-4 B3-2 RM-5 RS-3 RS-3 RS-3 RS-3 RS-3 RS-3 RS-3 RS-3 | 20 NEW CITY 20 WASHINGTON PARK 20 NEW CITY | Unverified | |
| 20-08-101-055-0000 20-08-121-044-0000 20-08-430-012-0000 20-15-110-025-0000 20-08-107-027-0000 20-08-414-024-0000 20-08-115-043-0000 20-08-318-027-0000 20-08-20-005-00000 20-08-20-005-00000 20-08-128-030-00000 20-08-128-030-00000 | 5725 S UNION AVE 1511 W 47TH ST 4948 S LOOMIS BLVD 5434 S HALSTED ST 5652 S PRAIRIE AVE 4741 S ELIZABETH ST 5218 S GREEN ST 4844 S RACINE AVE 5430 S BISHOP ST 843 W 53RD ST 5359 S MORGAN ST 5022 S ADA ST | Owned by City | RT-4 B3-2 RM-5 RS-3 RS-3 RS-3 RS-3 RS-3 RS-3 | 20 NEW CITY 20 WASHINGTON PARK 20 NEW CITY | Unverified | |

| 20-08-400-030-0000 | 5128 S MAY ST | Owned by City | - | RS-3 | 20 NEW CITY | Unverified | - |
|------------------------------------------|---------------------------------------------------------|--------------------------------|---|--------------|------------------------------------------|------------------------------------------|-------------|
| 20-08-401-026-0000 | 5104 S ABERDEEN ST | Owned by City | - | B3-2 | 20 NEW CITY | Unverified | - |
| 20-08-402-022-0000 | 5157 S ABERDEEN ST | Owned by City | - | RS-3 | 20 NEW CITY | Unverified | - |
| 20-08-402-036-0000 | 5136 S CARPENTER ST | Owned by City | - | RS-3 | 20 NEW CITY | Unverified | - |
| 20-08-128-038-0000 | 1356 W 51ST ST | Owned by City | - | B3-2 | 20 NEW CITY | Unverified Unverified | |
| 20-15-124-019-0000 20-15-301-006-0000 | 5816 S DR MARTIN LUTHER KING JR DR 5943 S WABASH AVE | Owned by City Owned by City | - | RM-5 RT-4 | 20 WASHINGTON PARK 20 WASHINGTON PARK | Unverified | - |
| 20-15-105-015-0000 | 216 E 56TH ST | Owned by City | _ | RM-5 | 20 WASHINGTON PARK | Unverified | |
| 20-15-105-018-0000 | 230 E 56TH ST | Owned by City | _ | RM-5 | 20 WASHINGTON PARK | Unverified | |
| 20-08-403-026-0000 | 5151 S CARPENTER ST | Owned by City | _ | RS-3 | 20 NEW CITY | Unverified | = = |
| 20-08-406-039-0000 | 914 W 52ND ST | Owned by City | | RS-3 | 20 NEW CITY | Unverified | |
| 20-08-129-025-0000 | 5014 S THROOP ST | Owned by City | - | RS-3 | 20 NEW CITY | Unverified | - |
| 20-08-130-008-0000 | 5021 S THROOP ST | Owned by City | - | RS-3 | 20 NEW CITY | Unverified | - |
| 20-08-130-046-0000 | 1234 W 51ST ST | Owned by City | - | B3-2 | 20 NEW CITY | Unverified | - |
| 20-09-300-009-0000 | 5123 S HALSTED ST | Owned by City | - | C1-2 | 20 NEW CITY | Unverified | |
| 20-09-318-028-0000 | 6255 S STATE ST | Owned by City | - | C1-2 | 20 WASHINGTON PARK | Unverified | |
| 20-09-300-015-0000 | 5137 S HALSTED ST | Owned by City | - | C1-2 | 20 NEW CITY | Unverified | |
| 20-16-218-038-0000 | 5762 S LA SALLE ST | Owned by City | - | RS-3 | 20 ENGLEWOOD | Verified | 4/20/2005 - |
| 20-22-229-040-0000 | 648 E 67TH ST | Owned by City | - | B3-2 | 20 WOODLAWN | Unverified | - |
| 20-21-204-033-0000 | 6214 S STEWART AVE | Owned by City | - | RS-3 | 20 ENGLEWOOD | Unverified | - |
| 20-22-406-034-0000 | 6746 S COTTAGE GROVE AVE | Owned by City | - | C2-2 | 20 WOODLAWN | Unverified | - |
| 20-22-223-019-0000 | 6549 S EVANS AVE | Owned by City | - | RT-4 | 20 WOODLAWN | Unverified | 2/5/2002 |
| 20-16-219-033-0000 20-08-310-009-0000 | 5849 S LA SALLE ST 5223 S LAFLIN ST | Owned by City Owned by City | - | RS-3 RS-3 | 20 ENGLEWOOD 20 NEW CITY | Verified Unverified | 2/5/2002 - |
| 20-17-207-010-0000 | 5545 S GREEN ST | Owned by City | - | RS-3 | 20 NEW CITY 20 ENGLEWOOD | Unverified | - |
| 20-08-406-017-0000 | 929 W 51ST PL | Owned by City | _ | RS-3 | 20 NEW CITY | Partially Verified | |
| 20-22-105-045-0000 | 6636 S MICHIGAN AVE | Owned by City | _ | RS-3 | 20 GREATER GRAND CROSSING | Partially Verified | |
| 20-08-422-042-0000 | 5350 S HALSTED ST | Owned by City | _ | C1-2 | 20 NEW CITY | Unverified | _ |
| 20-15-310-023-0000 | 6028 S CALUMET AVE | Owned by City | | RM-5 | 20 WASHINGTON PARK | Partially Verified | |
| 20-16-404-015-0000 | 5949 S WENTWORTH AVE | Owned by City | - | C1-1 | 20 ENGLEWOOD | Partially Verified | |
| 20-16-102-066-0000 | 5604 S LOWE AVE | Owned by City | - | RS-3 | 20 ENGLEWOOD | Partially Verified | - |
| 20-08-221-035-0000 | 5042 S HALSTED ST | Owned by City | - | C1-2 | 20 NEW CITY | Partially Verified | - |
| 20-09-112-021-0000 | 723 W 50TH ST | Owned by City | - | RS-3 | 20 NEW CITY | Unverified | = = |
| 20-09-308-030-0000 | 5228 S EMERALD AVE | Owned by City | - | RS-3 | 20 NEW CITY | Unverified | |
| 20-16-218-027-0000 | 145 W 57TH PL | Owned by City | - | RS-3 | 20 ENGLEWOOD | Partially Verified | - |
| 20-16-221-036-0000 | 5800 S STATE ST | Owned by City | - | C1-2 | 20 WASHINGTON PARK | Unverified | - |
| 20-16-101-015-0000 | 5539 S EMERALD AVE | Owned by City | - | RS-3 | 20 ENGLEWOOD | Partially Verified | |
| 20-15-124-007-0000 | 5827 S CALUMET AVE | Owned by City | - | RM-5 | 20 WASHINGTON PARK | Unverified | |
| 20-09-308-037-0000 | 5248 S EMERALD AVE | Owned by City | - | RS-3 | 20 NEW CITY | Unverified | - |
| 20-09-301-021-0000 | 5159 S EMERALD AVE | Owned by City | - | RS-3 | 20 NEW CITY | Unverified | - |
| 20-16-115-018-0000 | 5745 S LOWE AVE | Owned by City | - | RS-3 | 20 ENGLEWOOD | Partially Verified | - |
| 20-15-307-022-0000 | 6022 S WABASH AVE | Owned by City | - | RT-4 | 20 WASHINGTON PARK | Unverified | - |
| 20-08-425-019-0000 | 5404 S CARPENTER ST | Owned by City | - | RS-3 | 20 NEW CITY | Unverified | - |
| 20-08-127-041-0000 | 1414 W 51ST ST | Owned by City | - | B3-2 RS-3 | 20 NEW CITY 20 ENGLEWOOD | Unverified Unverified | - |
| 20-16-218-029-0000 20-08-310-015-0000 | 5738 S LA SALLE ST 5212 S BISHOP ST | Owned by City Owned by City | - | RS-3 | 20 NEW CITY | Partially Verified | - |
| 20-08-426-030-0000 | 1022 W GARFIELD BLVD | Owned by City | | RS-3 | 20 NEW CITY | Partially Verified | |
| 20-16-219-020-0000 | 5815 S LA SALLE ST | Owned by City | _ | RS-3 | 20 ENGLEWOOD | Unverified | |
| 20-09-324-024-0000 | 742 W 54TH PL | Owned by City | | RS-3 | 20 NEW CITY | Unverified | |
| 20-22-402-008-0000 | 6723 S RHODES AVE | Owned by City | - | RS-3 | 20 WOODLAWN | Partially Verified | |
| 20-22-203-045-0000 | 6356 S ST LAWRENCE AVE | Owned by City | - | RT-4 | 20 WOODLAWN | Partially Verified | |
| 20-08-303-034-0000 | 5130 S LOOMIS BLVD | Owned by City | - | RT-4 | 20 NEW CITY | Unverified | - |
| 20-08-405-017-0000 | 817 W 51ST ST | Owned by City | - | B3-2 | 20 NEW CITY | Partially Verified | |
| 20-15-307-009-0000 | 6008 S WABASH AVE | Owned by City | - | RT-4 | 20 WASHINGTON PARK | Unverified | - |
| 20-15-121-009-0000 | 5830 S WABASH AVE | Owned by City | - | RT-4 | 20 WASHINGTON PARK | Partially Verified | |
| 20-16-218-048-0000 | 5826 S LA SALLE ST | Owned by City | - | RS-3 | 20 ENGLEWOOD | Partially Verified | |
| 20-16-121-025-0000 | 5820 S UNION AVE | Owned by City | - | RS-3 | 20 ENGLEWOOD | Partially Verified | |
| 20-09-309-025-0000 | 5200 S UNION AVE | Owned by City | - | RS-3 | 20 NEW CITY | Partially Verified | - |
| 20-15-118-013-0000 | 5700 S DR MARTIN LUTHER KING JR DR | Owned by City | - | RM-5 | 20 WASHINGTON PARK | Partially Verified | |
| 20-22-222-023-0000 | 6500 S EVANS AVE | Owned by City | - | RT-4 | 20 WOODLAWN | Unverified | - |
| 20-08-413-016-0000 20-15-106-025-0000 | 5241 S SANGAMON ST | Owned by City | - | RS-3 | 20 NEW CITY | Unverified | - |
| 20-16-218-028-0000 | 323 E 55TH PL 149 W 57TH PL | Owned by City Owned by City | - | RM-5 RS-3 | 20 WASHINGTON PARK 20 ENGLEWOOD | Partially Verified Partially Verified | - |
| 20-08-302-033-0000 | 5134 S BISHOP ST | Owned by City | | RS-3 | 20 NEW CITY | Unverified | |
| 20-08-416-013-0000 | 5331 S MAY ST | Owned by City | | RS-3 | 20 NEW CITY | Unverified | |
| 20-08-405-028-0000 | 832 W 51ST PL | Owned by City | _ | RS-3 | 20 NEW CITY | Unverified | _ |
| 20-15-404-007-0000 | 6017 S RHODES AVE | Owned by City | | RM-5 | 20 WOODLAWN | Partially Verified | |
| 20-16-407-009-0000 | 333 W 60TH ST | Owned by City | - | RS-3 | 20 ENGLEWOOD | Unverified | |
| 20-16-404-014-0000 | 5945 S WENTWORTH AVE | Owned by City | - | C1-1 | 20 ENGLEWOOD | Partially Verified | - |
| 20-08-407-011-0000 | 829 W 51ST PL | Owned by City | - | RS-3 | 20 NEW CITY | Unverified | - |
| 20-09-308-041-0000 | 5256 S EMERALD AVE | Owned by City | - | RS-3 | 20 NEW CITY | Unverified | - |
| 20-22-401-017-0000 | 6739 S EBERHART AVE | Owned by City | - | RS-3 | 20 WOODLAWN | Unverified | - |
| 20-08-404-019-0000 | 913 W 51ST ST | Owned by City | - | RT-4 | 20 NEW CITY | Unverified | - |
| 20-15-106-018-0000 | 5520 S DR MARTIN LUTHER KING JR DR | Owned by City | - | RM-5 | 20 WASHINGTON PARK | Partially Verified | |
| 20-08-217-042-0000 | 1010 W 51ST ST | Owned by City | - | B3-2 | 20 NEW CITY | Unverified | - |
| 20-15-124-020-0000 | 5820 S DR MARTIN LUTHER KING JR DR | Owned by City | - | RM-5 | 20 WASHINGTON PARK | Partially Verified | - |
| 20-08-124-016-0000 20-16-100-011-0000 | 5037 S ASHLAND AVE 5535 S HALSTED ST | Owned by City Owned by City | - | B3-2 B3-2 | 20 NEW CITY 20 ENGLEWOOD | Unverified Unverified | |
| 20-08-301-030-0000 | 5116 S LAFLIN ST | Owned by City | - | RS-3 | 20 NEW CITY | Partially Verified | - |
| 20-08-416-007-0000 | 5319 S MAY ST | Owned by City | | RS-3 | 20 NEW CITY | Unverified | |
| 20-08-412-030-0000 | 5224 S SANGAMON ST | Owned by City | _ | RS-3 | 20 NEW CITY | Unverified | |
| 20-16-409-008-0000 | 339 W 60TH PL | Owned by City | _ | RS-3 | 20 ENGLEWOOD | Unverified | |
| 20-08-216-006-0000 | 5015 S ABERDEEN ST | Owned by City | _ | RS-3 | 20 NEW CITY | Unverified | _ |
| 20-07-227-044-0000 | 1750 W 51ST ST | Owned by City | - | B3-1 | 20 NEW CITY | Unverified | _ |
| 20-09-308-035-0000 | 5240 S EMERALD AVE | Owned by City | - | RS-3 | 20 NEW CITY | Unverified | - |
| 20-08-317-030-0000 | 5428 S LAFLIN ST | Owned by City | - | RS-3 | 20 NEW CITY | Unverified | - |
| 20-08-407-027-0000 | 832 W 52ND ST | Owned by City | - | RS-3 | 20 NEW CITY | Unverified | - |
| 20-16-102-062-0000 | 5548 S LOWE AVE | Owned by City | - | RS-3 | 20 ENGLEWOOD | Unverified | - |
| 20-08-313-040-0000 | 5340 S LAFLIN ST | Owned by City | - | RS-3 | 20 NEW CITY | Unverified | - |
| 20-15-111-015-0000 | 5628 S CALUMET AVE | Owned by City | - | RM-5 | 20 WASHINGTON PARK | Unverified | - |
| 20-16-400-025-0000 | 312 W 59TH PL | Owned by City | - | RS-3 | 20 ENGLEWOOD | Unverified | - |
| 20-08-219-020-0000 | 854 W 50TH PL | Owned by City | - | RS-3 | 20 NEW CITY | Unverified | - |
| 20-08-426-003-0000 | 5405 S CARPENTER ST | Owned by City | - | RS-3 | 20 NEW CITY | Unverified | - |
| 20-16-221-042-0000 | 5840 S STATE ST | Owned by City | - | C1-2 | 20 WASHINGTON PARK | Unverified | - |
| 20-08-215-008-0000 | 5019 S MAY ST 6024 S WARASH AVE | Owned by City | - | RS-3 | 20 NEW CITY 20 WASHINGTON PARK | Unverified | |
| 20-15-307-023-0000 | 6024 S WABASH AVE | Owned by City | - | RT-4 RS-3 | 20 WASHINGTON PARK 20 NEW CITY | Unverified Partially Verified | |
| 20-08-115-014-0000 20-15-123-022-0000 | 4831 S ELIZABETH ST 5803 S PRAIRIE AVE | Owned by City Owned by City | - | RS-3 B3-3 | 20 NEW CITY 20 WASHINGTON PARK | Partially Verified Partially Verified | |
| 20-08-127-025-0000 | 5016 S LOOMIS BLVD | Owned by City | _ | RT-4 | 20 NEW CITY | Partially Verified | - |
| 20-08-430-016-0000 | 5444 S HALSTED ST | Owned by City | - | B3-2 | 20 NEW CITY | Unverified | _ |
| 20-09-317-030-0000 | 5316 S UNION AVE | Owned by City | - | RS-3 | 20 NEW CITY | Partially Verified | - |
| | | | | | | | |

| 20-08-405-004-0000 | 851 W 51ST ST | Owned by City | - | RS-3 | 20 NEW CITY | Unverified | = | - |
|--------------------|------------------------------------|---------------|---|--------------|---------------------------|--------------------|---|---|
| 20-08-113-023-0000 | 4855 S ADA ST | Owned by City | - | RS-3 | 20 NEW CITY | Unverified | - | - |
| 20-08-216-037-0000 | 1054 W 51ST ST | Owned by City | - | B3-2 | 20 NEW CITY | Partially Verified | - | - |
| 20-23-109-048-0000 | 6468 S UNIVERSITY AVE | Owned by City | - | B1-2 | 20 WOODLAWN | Unverified | - | - |
| 20-08-412-021-0000 | 5200 S SANGAMON ST | Owned by City | - | RS-3 | 20 NEW CITY | Unverified | - | - |
| 20-22-304-015-0000 | 6731 S PRAIRIE AVE | Owned by City | - | RS-3 | 20 GREATER GRAND CROSSING | Partially Verified | _ | _ |
| 20-16-102-018-0000 | 5521 S UNION AVE | Owned by City | _ | RS-3 | 20 ENGLEWOOD | Partially Verified | _ | _ |
| 20-16-221-015-0000 | 5765 S LAFAYETTE AVE | Owned by City | | RS-3 | 20 WASHINGTON PARK | Partially Verified | | |
| | | | - | | | | | - |
| 20-17-215-001-0000 | 813 W 56TH ST | Owned by City | - | B2-3 | 20 ENGLEWOOD | Partially Verified | - | - |
| 20-08-319-006-0000 | 5413 S BISHOP ST | Owned by City | - | RS-3 | 20 NEW CITY | Unverified | - | - |
| 20-08-119-013-0000 | 1352 W 49TH PL | Owned by City | - | RS-3 | 20 NEW CITY | Unverified | - | - |
| 20-08-416-019-0000 | 5349 S MAY ST | Owned by City | - | RS-3 | 20 NEW CITY | Unverified | - | - |
| 20-16-415-007-0000 | 6119 S STEWART AVE | Owned by City | - | RS-3 | 20 ENGLEWOOD | Partially Verified | - | - |
| 20-08-405-024-0000 | 842 W 51ST PL | Owned by City | - | RS-3 | 20 NEW CITY | Partially Verified | - | - |
| 20-08-415-022-0000 | 5357 S RACINE AVE | Owned by City | - | RT-4 | 20 NEW CITY | Unverified | - | - |
| 20-16-219-045-0000 | 5762 S PERRY AVE | Owned by City | _ | M1-1 | 20 WASHINGTON PARK | Partially Verified | - | - |
| 20-16-412-026-0000 | 6073 S LA SALLE ST | Owned by City | _ | RS-3 | 20 ENGLEWOOD | Unverified | _ | _ |
| | | | _ | RT-4 | 20 WOODLAWN | Unverified | | |
| 20-22-223-001-0000 | 6501 S EVANS AVE | Owned by City | - | | | | - | - |
| 20-08-417-001-0000 | 5301 S ABERDEEN ST | Owned by City | - | RS-3 | 20 NEW CITY | Unverified | - | - |
| 20-09-324-015-0000 | 731 W 54TH ST | Owned by City | - | RS-3 | 20 NEW CITY | Unverified | - | - |
| 20-15-402-006-0000 | 6029 S VERNON AVE | Owned by City | - | RM-5 | 20 WOODLAWN | Unverified | - | - |
| 20-15-405-024-0000 | 6042 S CHAMPLAIN AVE | Owned by City | - | RM-5 | 20 WOODLAWN | Partially Verified | - | - |
| 20-16-218-042-0000 | 5808 S LA SALLE ST | Owned by City | - | RS-3 | 20 ENGLEWOOD | Unverified | - | - |
| 20-15-401-025-0000 | 6042 S VERNON AVE | Owned by City | - | RM-5 | 20 WOODLAWN | Partially Verified | - | - |
| 20-22-205-023-0000 | 6312 S LANGLEY AVE | Owned by City | _ | RT-4 | 20 WOODLAWN | Partially Verified | - | - |
| 20-08-417-022-0000 | 5357 S ABERDEEN ST | Owned by City | _ | RS-3 | 20 NEW CITY | Unverified | _ | _ |
| 20-08-122-047-0000 | 1304 W 50TH ST | Owned by City | | RT-4 | 20 NEW CITY | | | |
| | | | - | | | Partially Verified | | - |
| 20-08-428-046-0000 | 5420 S HALSTED ST | Owned by City | - | B3-2 | 20 NEW CITY | Unverified | - | - |
| 20-08-216-028-0000 | 5024 S CARPENTER ST | Owned by City | - | RS-3 | 20 NEW CITY | Unverified | - | - |
| 20-08-310-014-0000 | 5208 S BISHOP ST | Owned by City | - | RS-3 | 20 NEW CITY | Unverified | - | - |
| 20-09-300-021-0000 | 748 W 52ND ST | Owned by City | - | C1-2 | 20 NEW CITY | Partially Verified | - | - |
| 20-16-218-052-0000 | 5836 S LA SALLE ST | Owned by City | - | RS-3 | 20 ENGLEWOOD | Partially Verified | - | - |
| 20-15-113-028-0000 | 5727 S WABASH AVE | Owned by City | - | RT-4 | 20 WASHINGTON PARK | Partially Verified | - | - |
| 20-08-130-010-0000 | 5025 S THROOP ST | Owned by City | _ | RS-3 | 20 NEW CITY | Partially Verified | - | _ |
| 20-08-309-032-0000 | 5224 S LAFLIN ST | Owned by City | _ | RS-3 | 20 NEW CITY | Unverified | _ | _ |
| 20-08-121-024-0000 | 4944 S LOOMIS BLVD | Owned by City | | RT-4 | 20 NEW CITY | Partially Verified | | |
| | | | - | B3-2 | | Unverified | - | - |
| 20-22-401-023-0000 | 6710 S RHODES AVE | Owned by City | - | | 20 WOODLAWN | | - | - |
| 20-16-219-021-0000 | 5817 S LA SALLE ST | Owned by City | - | RS-3 | 20 ENGLEWOOD | Unverified | - | - |
| 20-16-418-003-0000 | 251 W 61ST ST | Owned by City | - | RS-3 | 20 ENGLEWOOD | Unverified | - | - |
| 20-22-215-020-0000 | 6400 S COTTAGE GROVE AVE | Owned by City | - | B3-3 | 20 WOODLAWN | Partially Verified | - | - |
| 20-15-106-020-0000 | 5532 S DR MARTIN LUTHER KING JR DR | Owned by City | - | RM-5 | 20 WASHINGTON PARK | Partially Verified | - | - |
| 20-08-408-043-0000 | 5248 S MAY ST | Owned by City | - | RS-3 | 20 NEW CITY | Unverified | - | - |
| 20-16-114-031-0000 | 5718 S LOWE AVE | Owned by City | - | RS-3 | 20 ENGLEWOOD | Unverified | - | - |
| 20-08-219-012-0000 | 831 W 50TH ST | Owned by City | _ | RS-3 | 20 NEW CITY | Unverified | - | - |
| 20-16-101-048-0000 | 5534 S UNION AVE | Owned by City | _ | RS-3 | 20 ENGLEWOOD | Partially Verified | _ | _ |
| 20-16-121-020-0000 | 5806 S UNION AVE | Owned by City | | RS-3 | 20 ENGLEWOOD | Partially Verified | | |
| | | | - | | | | - | - |
| 20-15-300-015-0000 | 5918 S WABASH AVE | Owned by City | - | RT-4 | 20 WASHINGTON PARK | Unverified | - | - |
| 20-08-420-007-0000 | 839 W 53RD ST | Owned by City | - | RS-3 | 20 NEW CITY | Partially Verified | - | - |
| 20-15-106-021-0000 | 5538 S DR MARTIN LUTHER KING JR DR | Owned by City | - | RM-5 | 20 WASHINGTON PARK | Partially Verified | - | - |
| 20-08-403-021-0000 | 5139 S CARPENTER ST | Owned by City | - | RS-3 | 20 NEW CITY | Unverified | - | - |
| 20-09-324-016-0000 | 729 W 54TH ST | Owned by City | - | RS-3 | 20 NEW CITY | Unverified | - | - |
| 20-08-313-041-0000 | 5344 S LAFLIN ST | Owned by City | - | RS-3 | 20 NEW CITY | Unverified | - | - |
| 20-08-107-029-0000 | 4745 S ELIZABETH ST | Owned by City | - | RS-3 | 20 NEW CITY | Unverified | _ | _ |
| 20-22-401-025-0000 | 6714 S RHODES AVE | Owned by City | _ | RS-3 | 20 WOODLAWN | Unverified | _ | _ |
| 20-08-422-014-0000 | 837 W 53RD PL | Owned by City | | RS-3 | 20 NEW CITY | Partially Verified | | |
| | | | - | | | | | - |
| 20-08-315-007-0000 | 5313 S BISHOP ST | Owned by City | - | RS-3 | 20 NEW CITY | Unverified | - | - |
| 20-09-112-045-0000 | 5022 S UNION AVE | Owned by City | - | RS-3 | 20 NEW CITY | Unverified | - | - |
| 20-15-306-013-0000 | 6039 S STATE ST | Owned by City | - | B1-2 | 20 WASHINGTON PARK | Unverified | - | - |
| 20-09-309-042-0000 | 5244 S UNION AVE | Owned by City | - | RS-3 | 20 NEW CITY | Partially Verified | - | - |
| 20-16-216-053-0000 | 327 W 58TH ST | Owned by City | - | RS-3 | 20 ENGLEWOOD | Partially Verified | - | - |
| 20-22-310-042-0000 | 6848 S CALUMET AVE | Owned by City | - | RS-3 | 20 GREATER GRAND CROSSING | Unverified | - | - |
| 20-08-404-016-0000 | 921 W 51ST ST | Owned by City | - | RT-4 | 20 NEW CITY | Unverified | - | - |
| 20-08-303-033-0000 | 5128 S LOOMIS BLVD | Owned by City | - | RT-4 | 20 NEW CITY | Unverified | - | - |
| 20-08-217-001-0000 | 5003 S CARPENTER ST | Owned by City | _ | RS-3 | 20 NEW CITY | Unverified | - | _ |
| 20-08-405-016-0000 | 819 W 51ST ST | Owned by City | _ | RS-3 | 20 NEW CITY | Unverified | _ | _ |
| 20-15-303-002-0000 | 5903 S INDIANA AVE | | | RM-5 | 20 WASHINGTON PARK | Partially Verified | | |
| | | Owned by City | - | | | | - | - |
| 20-16-405-034-0000 | 31 W 59TH ST | Owned by City | - | C1-2 | 20 WASHINGTON PARK | Unverified | - | - |
| 20-16-101-061-0000 | 5626 S UNION AVE | Owned by City | - | RS-3 | 20 ENGLEWOOD | Unverified | - | - |
| 20-16-100-054-0000 | 5606 S EMERALD AVE | Owned by City | - | RS-3 | 20 ENGLEWOOD | Partially Verified | - | - |
| 20-08-215-015-0000 | 5035 S MAY ST | Owned by City | - | RS-3 | 20 NEW CITY | Unverified | - | - |
| 20-17-207-020-0000 | 5538 S HALSTED ST | Owned by City | - | B3-2 | 20 ENGLEWOOD | Partially Verified | - | - |
| 20-08-428-045-0000 | 5418 S HALSTED ST | Owned by City | - | B3-2 | 20 NEW CITY | Unverified | = | - |
| 20-15-420-001-0000 | 601 E 62ND ST | Owned by City | - | RM-5 | 20 WOODLAWN | Unverified | - | - |
| 20-08-215-004-0000 | 5009 S MAY ST | Owned by City | - | RS-3 | 20 NEW CITY | Unverified | = | - |
| 20-16-404-012-0000 | 5939 S WENTWORTH AVE | Owned by City | - | C1-1 | 20 ENGLEWOOD | Unverified | _ | _ |
| 20-16-404-018-0000 | 5955 S WENTWORTH AVE | Owned by City | _ | C1-1 | 20 ENGLEWOOD | Unverified | - | _ |
| 20-08-220-001-0000 | 5035 S MORGAN ST | Owned by City | - | RS-3 | 20 NEW CITY | Unverified | _ | |
| | | | - | | | | - | - |
| 20-08-127-042-0000 | 1412 W 51ST ST | Owned by City | - | B3-2 | 20 NEW CITY | Unverified | - | - |
| 20-08-412-023-0000 | 5204 S SANGAMON ST | Owned by City | - | RS-3 | 20 NEW CITY | Unverified | - | - |
| 20-08-315-024-0000 | 5347 S BISHOP ST | Owned by City | - | RS-3 | 20 NEW CITY | Partially Verified | - | - |
| 20-16-404-020-0000 | 5902 S LA SALLE ST | Owned by City | - | RS-3 | 20 ENGLEWOOD | Unverified | - | - |
| 20-15-315-059-0000 | 6224 S PRAIRIE AVE | Owned by City | - | RM-5 | 20 WASHINGTON PARK | Partially Verified | - | - |
| 20-22-222-031-0000 | 6518 S EVANS AVE | Owned by City | - | RT-4 | 20 WOODLAWN | Partially Verified | - | - |
| 20-08-411-010-0000 | 5217 S CARPENTER ST | Owned by City | - | RS-3 | 20 NEW CITY | Unverified | - | - |
| 20-16-219-014-0000 | 5801 S LA SALLE ST | Owned by City | _ | RS-3 | 20 ENGLEWOOD | Unverified | - | _ |
| 20-09-300-011-0000 | 5129 S HALSTED ST | Owned by City | _ | C1-2 | 20 NEW CITY | Unverified | _ | _ |
| | | | | C1-2 RM-5 | 20 WASHINGTON PARK | | _ | Ī |
| 20-15-123-003-0000 | 5821 S PRAIRIE AVE | Owned by City | - | | | Partially Verified | - | - |
| 20-08-416-017-0000 | 5343 S MAY ST | Owned by City | - | RS-3 | 20 NEW CITY | Unverified | - | - |
| 20-16-219-029-0000 | 5837 S LA SALLE ST | Owned by City | - | RS-3 | 20 ENGLEWOOD | Unverified | - | - |
| 20-22-202-028-0000 | 6330 S RHODES AVE | Owned by City | - | RT-4 | 20 WOODLAWN | Partially Verified | - | - |
| 20-22-228-027-0000 | 6614 S CHAMPLAIN AVE | Owned by City | - | RT-4 | 20 WOODLAWN | Partially Verified | - | - |
| 20-09-112-012-0000 | 745 W 50TH ST | Owned by City | - | B3-2 | 20 NEW CITY | Unverified | = | - |
| 20-08-409-024-0000 | 5202 S ABERDEEN ST | Owned by City | - | RS-3 | 20 NEW CITY | Unverified | - | - |
| 20-08-410-020-0000 | 5249 S ABERDEEN ST | Owned by City | - | RS-3 | 20 NEW CITY | Unverified | - | - |
| 20-08-430-007-0000 | 825 W 54TH PL | Owned by City | _ | RS-3 | 20 NEW CITY | Unverified | = | _ |
| 20-08-407-007-0000 | 839 W 51ST PL | Owned by City | _ | RS-3 | 20 NEW CITY | Partially Verified | _ | |
| | | | - | | | | - | - |
| 20-16-412-027-0000 | 6075 S LA SALLE ST | Owned by City | - | RS-3 | 20 ENGLEWOOD | Unverified | - | - |
| 20-09-301-023-0000 | 5108 S UNION AVE | Owned by City | - | C1-2 | 20 NEW CITY | Unverified | - | - |
| 20-09-316-027-0000 | 5314 S EMERALD AVE | Owned by City | - | RS-3 | 20 NEW CITY | Unverified | = | - |
| 20-15-306-010-0000 | 6020 S STATE ST | Owned by City | - | C1-2 | 20 WASHINGTON PARK | Partially Verified | - | - |
| | | | | | | University and | | |
| 20-16-219-026-0000 | 5829 S LA SALLE ST | Owned by City | - | RS-3 | 20 ENGLEWOOD | Unverified | - | - |

| 20-08-428-036-0000 | 820 W 54TH PL | Owned by City | - | RS-3 | 20 NEW CITY | Unverified | = | - |
|----------------------------------------------------------------------------------------------------------------------------------------------------------------------------------------------------|----------------------------------------------------------------------------------------------------------------------------------------------------------------------------------|--------------------------------------------------------------------------------------------------------------------------------------|-------------|----------------------------------------------|--------------------------------------------------------------------------------------------------------|------------------------------------------------------------------------------------------------------------------|----------------------------|---|
| 20-08-422-041-0000 | 5346 S HALSTED ST | Owned by City | - | C1-2 | 20 NEW CITY | Partially Verified | - | - |
| 20-08-407-032-0000 | 818 W 52ND ST | Owned by City | - | RS-3 | 20 NEW CITY | Unverified | - | - |
| 20-09-309-032-0000 | 5218 S UNION AVE | Owned by City | - | RS-3 | 20 NEW CITY | Unverified | - | - |
| 20-15-307-011-0000 | 6006 S MICHIGAN AVE | Owned by City | - | RM-5 | 20 WASHINGTON PARK | Unverified | = | - |
| 20-15-121-007-0000 | 5822 S MICHIGAN AVE | Owned by City | - | RM-5 | 20 WASHINGTON PARK | Partially Verified | - | _ |
| 20-08-124-027-0000 | 5004 S JUSTINE ST | Owned by City | _ | RT-4 | 20 NEW CITY | Unverified | _ | _ |
| 20-08-314-024-0000 | 5359 S LAFLIN ST | Owned by City | | RS-3 | 20 NEW CITY | Partially Verified | | |
| 20-08-420-024-0000 | | | - | | 20 NEW CITY | | - | - |
| | 838 W 53RD PL | Owned by City | - | RS-3 | | Unverified | - | - |
| 20-08-426-001-0000 | 5401 S CARPENTER ST | Owned by City | - | RS-3 | 20 NEW CITY | Unverified | - | - |
| 20-08-407-028-0000 | 828 W 52ND ST | Owned by City | - | RS-3 | 20 NEW CITY | Unverified | = | - |
| 20-08-303-030-0000 | 5122 S LOOMIS BLVD | Owned by City | - | RT-4 | 20 NEW CITY | Unverified | - | - |
| 20-08-219-001-0000 | 857 W 50TH ST | Owned by City | - | RS-3 | 20 NEW CITY | Unverified | - | - |
| 20-15-401-024-0000 | 6040 S VERNON AVE | Owned by City | - | RM-5 | 20 WOODLAWN | Partially Verified | = | - |
| 20-09-317-029-0000 | 5314 S UNION AVE | Owned by City | - | RS-3 | 20 NEW CITY | Unverified | - | - |
| 20-08-427-035-0000 | 910 W 54TH PL | Owned by City | _ | RS-3 | 20 NEW CITY | Unverified | = | _ |
| 20-08-121-020-0000 | 4934 S LOOMIS BLVD | Owned by City | _ | RT-4 | 20 NEW CITY | Unverified | _ | _ |
| 20-08-112-025-0000 | 4859 S LOOMIS BLVD | Owned by City | _ | RS-3 | 20 NEW CITY | Unverified | | |
| | | | - | | | | - | - |
| 20-08-302-025-0000 | 5159 S LAFLIN ST | Owned by City | - | RS-3 | 20 NEW CITY | Unverified | - | - |
| 20-16-219-005-0000 | 5749 S LA SALLE ST | Owned by City | - | RS-3 | 20 ENGLEWOOD | Unverified | - | - |
| 20-08-429-010-0000 | 917 W 54TH PL | Owned by City | - | RS-3 | 20 NEW CITY | Unverified | = | - |
| 20-08-408-032-0000 | 5220 S MAY ST | Owned by City | - | RS-3 | 20 NEW CITY | Unverified | - | - |
| 20-09-318-043-0000 | 5346 S UNION AVE | Owned by City | - | RS-3 | 20 NEW CITY | Partially Verified | - | - |
| 20-16-414-048-0000 | 6048 S STATE ST | Owned by City | - | C1-2 | 20 WASHINGTON PARK | Partially Verified | - | - |
| 20-16-220-030-0000 | 5746 S LAFAYETTE AVE | Owned by City | - | RS-3 | 20 WASHINGTON PARK | Unverified | - | - |
| 20-09-329-024-0000 | 654 W GARFIELD BLVD | Owned by City | - | RS-3 | 20 NEW CITY | Unverified | - | - |
| 20-08-303-019-0000 | 5135 S BISHOP ST | Owned by City | _ | RS-3 | 20 NEW CITY | Unverified | _ | _ |
| 20-08-217-039-0000 | 1020 W 51ST ST | Owned by City | | B3-2 | 20 NEW CITY | Unverified | | |
| | | | | | | | | |
| 20-08-125-006-0000 | 5011 S JUSTINE ST | Owned by City | - | RT-4 | 20 NEW CITY | Unverified | - | - |
| 20-08-318-030-0000 | 5440 S BISHOP ST | Owned by City | - | RS-3 | 20 NEW CITY | Unverified | - | - |
| 20-08-125-034-0000 | 5034 S LAFLIN ST | Owned by City | - | RT-4 | 20 NEW CITY | Partially Verified | = | - |
| 20-09-300-027-0000 | 5114 S EMERALD AVE | Owned by City | - | RS-3 | 20 NEW CITY | Unverified | - | - |
| 20-08-217-008-0000 | 5021 S CARPENTER ST | Owned by City | - | RS-3 | 20 NEW CITY | Unverified | = | - |
| 20-08-310-002-0000 | 5205 S LAFLIN ST | Owned by City | - | RS-3 | 20 NEW CITY | Unverified | - | - |
| 20-22-227-031-0000 | 6614 S ST LAWRENCE AVE | Owned by City | _ | RT-4 | 20 WOODLAWN | Partially Verified | = | _ |
| 20-09-325-017-0000 | 602 W 54TH PL | Owned by City | _ | RS-3 | 20 NEW CITY | Unverified | _ | _ |
| 20-15-100-017-0000 | 5536 S WABASH AVE | Owned by City | | RT-4 | 20 WASHINGTON PARK | Partially Verified | | |
| 20-16-402-002-0000 | | | | RS-3 | 20 ENGLEWOOD | | | |
| | 351 W 59TH PL | Owned by City | - | | | Unverified | - | - |
| 20-16-415-040-0000 | 339 W 61ST ST | Owned by City | - | RS-3 | 20 ENGLEWOOD | Partially Verified | - | - |
| 20-21-205-036-0000 | 6442 S YALE AVE | Owned by City | - | RT-4 | 20 ENGLEWOOD | Partially Verified | - | - |
| 20-08-416-002-0000 | 5307 S MAY ST | Owned by City | - | RS-3 | 20 NEW CITY | Unverified | - | - |
| 20-08-427-014-0000 | 925 W 54TH ST | Owned by City | - | RS-3 | 20 NEW CITY | Unverified | - | - |
| 20-09-112-020-0000 | 725 W 50TH ST | Owned by City | - | RS-3 | 20 NEW CITY | Unverified | = | - |
| 20-16-215-013-0000 | 5700 S STATE ST | Owned by City | - | C1-2 | 20 WASHINGTON PARK | Partially Verified | - | - |
| 20-08-216-019-0000 | 5000 S CARPENTER ST | Owned by City | _ | RS-3 | 20 NEW CITY | Unverified | - | _ |
| 20-08-116-024-0000 | 4912 S JUSTINE ST | Owned by City | _ | RT-4 | 20 NEW CITY | Unverified | _ | _ |
| | | | _ | RS-3 | 20 NEW CITY | Unverified | | |
| 20-08-214-032-0000 | 5024 S MAY ST | Owned by City | - | | | | - | - |
| 20-08-409-042-0000 | 5248 S ABERDEEN ST | Owned by City | - | RS-3 | 20 NEW CITY | Unverified | - | - |
| 20-08-216-016-0000 | 5041 S ABERDEEN ST | Owned by City | - | RS-3 | 20 NEW CITY | Unverified | - | - |
| 20-08-129-033-0000 | 5036 S THROOP ST | Owned by City | - | RS-3 | 20 NEW CITY | Partially Verified | = | - |
| 20-08-406-008-0000 | 5151 S MORGAN ST | Owned by City | - | RS-3 | 20 NEW CITY | Partially Verified | - | - |
| 20-08-216-009-0000 | 5021 S ABERDEEN ST | Owned by City | - | RS-3 | 20 NEW CITY | Unverified | = | - |
| 20-16-220-028-0000 | 5742 S LAFAYETTE AVE | Owned by City | - | RS-3 | 20 WASHINGTON PARK | Unverified | = | - |
| 20-08-130-012-0000 | 5031 S THROOP ST | Owned by City | - | RS-3 | 20 NEW CITY | Unverified | - | _ |
| 20-08-415-027-0000 | 5312 S MAY ST | Owned by City | _ | RS-3 | 20 NEW CITY | Partially Verified | _ | _ |
| 20-08-302-030-0000 | 5128 S BISHOP ST | Owned by City | _ | RS-3 | 20 NEW CITY | Unverified | | |
| | | | - | | | | - | - |
| 20-16-415-025-0000 | 313 W 61ST ST | Owned by City | - | RS-3 | 20 ENGLEWOOD | Unverified | - | - |
| 20-09-317-017-0000 | 5341 S EMERALD AVE | Owned by City | - | RS-3 | 20 NEW CITY | Partially Verified | - | - |
| 20-15-124-024-0000 | 5830 S DR MARTIN LUTHER KING JR DR | Owned by City | - | RM-5 | 20 WASHINGTON PARK | Partially Verified | - | - |
| 20-16-209-012-0000 | 334 W 58TH ST | Owned by City | - | RS-3 | 20 ENGLEWOOD | Unverified | = | - |
| 20-15-124-008-0000 | 5829 S CALUMET AVE | Owned by City | - | RM-5 | 20 WASHINGTON PARK | Unverified | - | - |
| 20-15-117-007-0000 | 5731 S PRAIRIE AVE | Owned by City | - | RM-5 | 20 WASHINGTON PARK | Unverified | - | - |
| 20-08-417-033-0000 | 5324 S CARPENTER ST | Owned by City | - | RS-3 | 20 NEW CITY | Partially Verified | = | - |
| 20-08-216-013-0000 | 5033 S ABERDEEN ST | Owned by City | - | RS-3 | 20 NEW CITY | Unverified | - | - |
| 20-08-422-011-0000 | 843 W 53RD PL | Owned by City | _ | RS-3 | 20 NEW CITY | Partially Verified | = | _ |
| 20-08-408-024-0000 | 5200 S MAY ST | Owned by City | _ | RS-3 | 20 NEW CITY | Unverified | _ | _ |
| 20-08-404-017-0000 | 919 W 51ST ST | Owned by City | | RT-4 | 20 NEW CITY | Unverified | | |
| 20-08-407-020-0000 | | | - | | | | - | - |
| | 850 W 52ND ST | Owned by City | - | RS-3 | 20 NEW CITY | Unverified | - | - |
| 20-16-219-019-0000 | 5813 S LA SALLE ST | Owned by City | - | RS-3 | 20 ENGLEWOOD | Unverified | - | - |
| 20-08-407-008-0000 | 835 W 51ST PL | Owned by City | - | RS-3 | 20 NEW CITY | Partially Verified | - | - |
| 20-15-315-021-0000 | 6242 S INDIANA AVE | Owned by City | - | RM-5 | 20 WASHINGTON PARK | Partially Verified | - | - |
| 20-16-115-022-0000 | 5755 S LOWE AVE | Owned by City | - | RS-3 | 20 ENGLEWOOD | Partially Verified | - | - |
| 20-15-114-007-0000 | 5715 S WABASH AVE | Owned by City | - | RT-4 | 20 WASHINGTON PARK | Unverified | - | - |
| 20-08-302-029-0000 | 5124 S BISHOP ST | Owned by City | - | RS-3 | 20 NEW CITY | Unverified | - | - |
| 20-15-309-018-0000 | 6018 S PRAIRIE AVE | Owned by City | - | RM-5 | 20 WASHINGTON PARK | Partially Verified | - | - |
| 20-08-124-029-0000 | 5010 S JUSTINE ST | Owned by City | - | RT-4 | 20 NEW CITY | Unverified | - | - |
| 20-08-428-031-0000 | 834 W 54TH PL | Owned by City | - | RS-3 | 20 NEW CITY | Unverified | - | - |
| 20-08-407-001-0000 | 857 W 51ST PL | Owned by City | _ | RS-3 | 20 NEW CITY | Unverified | _ | _ |
| 20-22-213-010-0000 | 6427 S CHAMPLAIN AVE | Owned by City | | RT-4 | 20 WOODLAWN | Unverified | | _ |
| | | Owned by City | | | | | | |
| 20-09-301-040-0000 | 5150 S UNION AVE | | - | RS-3 | 20 NEW CITY | Unverified | - | - |
| 20-08-111-003-0000 | 4805 S BISHOP ST | Owned by City | - | RT-4 | 20 NEW CITY | Unverified | - | - |
| 20-08-410-019-0000 | 5247 S ABERDEEN ST | Owned by City | - | RS-3 | 20 NEW CITY | Unverified | - | - |
| 20-08-430-028-0000 | 818 W GARFIELD BLVD | Owned by City | - | B3-2 | 20 NEW CITY | Unverified | - | - |
| 20-15-116-022-0000 | 5740 S PRAIRIE AVE | Owned by City | - | RM-5 | 20 WASHINGTON PARK | Unverified | - | - |
| 20-16-415-033-0000 | 6104 S PRINCETON AVE | Owned by City | - | RS-3 | 20 ENGLEWOOD | Partially Verified | - | - |
| 20-09-112-042-0000 | 5016 S UNION AVE | Owned by City | - | RS-3 | 20 NEW CITY | Unverified | - | - |
| 20-08-217-015-0000 | 5037 S CARPENTER ST | Owned by City | - | RS-3 | 20 NEW CITY | Unverified | _ | _ |
| 20-08-401-029-0000 | 5114 S ABERDEEN ST | Owned by City | _ | RS-3 | 20 NEW CITY | Unverified | _ | _ |
| 20-08-401-029-0000 | 5224 S EMERALD AVE | | - | RS-3 | 20 NEW CITY | Unverified | _ | - |
| | | Owned by City | - | | | | - | - |
| 20-15-304-017-0000 | 5959 S PRAIRIE AVE | Owned by City | - | RM-5 | 20 WASHINGTON PARK | Unverified | - | - |
| 20-16-220-009-0000 | | Owned by City | - | RS-3 | 20 WASHINGTON PARK | Partially Verified | - | - |
| | 5755 S PERRY AVE | | _ | RS-3 | 20 NEW CITY | Unverified | - | - |
| 20-08-214-039-0000 | 5042 S MAY ST | Owned by City | | | | | | |
| | | Owned by City Owned by City | - | RS-3 | 20 NEW CITY | Unverified | - | - |
| 20-08-214-039-0000 | 5042 S MAY ST | | - | RS-3 RS-3 | 20 NEW CITY 20 NEW CITY | Unverified Partially Verified | - | - |
| 20-08-214-039-0000 20-08-402-007-0000 | 5042 S MAY ST 5119 S ABERDEEN ST | Owned by City Owned by City | - | | 20 NEW CITY | Partially Verified | - | - |
| 20-08-214-039-0000 20-08-402-007-0000 20-09-301-043-0000 20-08-429-013-0000 | 5042 S MAY ST 5119 S ABERDEEN ST 5158 S UNION AVE 907 W 54TH PL | Owned by City Owned by City Owned by City | - - - | RS-3 RS-3 | 20 NEW CITY 20 NEW CITY | Partially Verified Partially Verified | - | - |
| 20-08-214-039-0000 20-08-402-007-0000 20-09-301-043-0000 20-08-429-013-0000 20-08-217-037-0000 | 5042 S MAY ST 5119 S ABERDEEN ST 5158 S UNION AVE 907 W 54TH PL 1024 W 51ST ST | Owned by City Owned by City Owned by City Owned by City | - | RS-3 RS-3 B3-2 | 20 NEW CITY 20 NEW CITY 20 NEW CITY | Partially Verified Partially Verified Unverified | - | - |
| 20-08-214-039-0000 20-08-402-007-0000 20-09-301-043-0000 20-08-429-013-0000 20-08-217-037-0000 20-09-308-034-0000 | 5042 S MAY ST 5119 S ABERDEEN ST 5158 S UNION AVE 907 W 54TH PL 1024 W 515T ST 5338 S EMERALD AVE | Owned by City Owned by City Owned by City Owned by City Owned by City | - - | RS-3 RS-3 B3-2 RS-3 | 20 NEW CITY 20 NEW CITY 20 NEW CITY 20 NEW CITY | Partially Verified Partially Verified Unverified Partially Verified | - | - |
| 20-08-214-039-0000 20-08-402-007-0000 20-09-301-043-0000 20-08-429-013-0000 20-08-217-037-0000 20-09-308-034-0000 20-15-304-024-0000 | 5042 S MAY ST 5119 S ABERDEEN ST 5158 S UNION AVE 907 W 54TH PL 1024 W 515T ST 5338 S EMERALD AVE 5913 S CALUMET AVE | Owned by City Owned by City Owned by City Owned by City Owned by City Owned by City | - - | RS-3 RS-3 B3-2 RS-3 RM-5 | 20 NEW CITY 20 WASHINGTON PARK | Partially Verified Partially Verified Unverified Partially Verified Partially Verified | - - - - - | - |
| 20-08-214-039-0000 20-08-402-007-0000 20-09-301-043-0000 20-08-429-013-0000 20-08-217-037-0000 20-09-308-034-0000 20-15-304-024-0000 20-09-316-036-0000 | 5042 S MAY ST 5119 S ABERDEEN ST 5158 S UNION AVE 907 W 54TH PL 1024 W 51ST ST 5338 S EMERALD AVE 5913 S CALUMET AVE 5338 S EMERALD AVE | Owned by City | - - | RS-3 RS-3 B3-2 RS-3 RM-5 RS-3 | 20 NEW CITY 20 NEW CITY 20 NEW CITY 20 NEW CITY 20 WASHINGTON PARK 20 NEW CITY | Partially Verified Partially Verified Unverified Partially Verified Partially Verified Unverified | - - - - - - | - |
| 20-08-214-039-0000 20-08-402-007-0000 20-09-301-043-0000 20-08-217-037-0000 20-08-217-037-0000 20-09-308-034-0000 20-15-304-024-0000 20-09-316-036-0000 20-08-318-002-0000 | 5042 S MAY ST 5119 S ABERDEEN ST 5158 S UNION AVE 907 W 54TH PL 1024 W 51ST ST 5338 S EMERALD AVE 5913 S CALUMET AVE 5338 S EMERALD AVE 5405 S LAFLIN ST | Owned by City Owned by City | - - | RS-3 RS-3 B3-2 RS-3 RM-5 RS-3 | 20 NEW CITY 20 WASHINGTON PARK 20 NEW CITY 20 NEW CITY | Partially Verified Partially Verified Unverified Partially Verified Partially Verified Unverified Unverified | - | - |
| 20-08-214-039-0000 20-08-402-007-0000 20-09-301-043-0000 20-08-429-013-0000 20-08-217-037-0000 20-09-308-034-0000 20-15-304-024-0000 20-09-316-036-0000 | 5042 S MAY ST 5119 S ABERDEEN ST 5158 S UNION AVE 907 W 54TH PL 1024 W 51ST ST 5338 S EMERALD AVE 5913 S CALUMET AVE 5338 S EMERALD AVE | Owned by City | - - | RS-3 RS-3 B3-2 RS-3 RM-5 RS-3 | 20 NEW CITY 20 NEW CITY 20 NEW CITY 20 NEW CITY 20 WASHINGTON PARK 20 NEW CITY | Partially Verified Partially Verified Unverified Partially Verified Partially Verified Unverified | - | - |

| 20-08-426-002-0000 | | | | | | | |
|-----------------------------------------------------------------------------------------------------------------------------------------------------------------------------------------------------------------------------------------------------------------------------------------------------------------------------------------------------------------------------------------------------------------------------------------------------------------------------------------------------------------------------------------------------------------------------------------------------------------------------------------------------------------------------------------------------------------------------------------------------------------------------------------------------------------------------------------------------------------------------------------------------------------------------------------------------------------------------------------------------------------------------|---------------------------------------------------------------------------------------------------------------------------------------------------------------------------------------------------------------------------------------------------------------------------------------------------------------------------------------------------------------------------------------------------------------------------------------------------------------------------------------------------------------------------------------------------------------------------------------------------------------------------------------------------------------------------------------------------------------------------------------------------------------------------------------------------------------------------------------------------------------------------------------------------------|-------------------------------------------------------------------------------------------------------------------------------------------------------------------------------------------------------------------------------------------------------------------------------------------------------------------------------------------------------------------------------------------------------------------------------------------------------------------------------------------------------------------------------------------------------------------------------------------------------------------------------------------------------------------------------------------------------------------------------------------------------------------------------------------------------------------------------------------------------------------------------------------------------------------------------------------------------------------------------------------------------------------------------------------------------------------------------------------------------------------------------------------------------------------------------------------------------------------------------------------------------------------|----------------------------------------------------------------------------------------------------------------------------------------------------------------------|--------------------------------------------------------------------------------------------------------------------------------------------------------------------------------------------------------------------------------------------------------------------------------------------------------------------------------------------------------------------------------------------------------------------------------------------------------------------------------------------------------------------------------------------------------------------------------------------------------------------------------------------------------------------------------------------------------------------------------------------------------------------------------------------------------------------------------------------------------------------------------------------------------------------------------------------------------------------------------------------------------------------------------------------------------------------------------------------------------------------------------------------------------------------------------------------------------------------------------------------------------------------------------------------------------------------------------------------------------------------------------------------------------------------------------------------------------------------------------------------------------------------------------------------------------------------------------------------------------------------------------------------------------------------------------------------------------------------------------------------------------------------------------------------------------------------------------------------------------------------------------------------------------------------------------------------------------------------------------------------------------------------------------------------------------------------------------------------------------------------------------|---------------------------------------------------------------------------------------------------------------------------------------------------------------------------------------------------------------------------------------------------------------------------------------------------------------------------------------------------------------------------------------------------------------------------------------------------------------------------------------------------------------------------------------------------------------------------------------------------------------------------------------------------------------------------------------------------------------------------------------------------|---|---|
| | 5403 S CARPENTER ST | Owned by City - | RS-3 | 20 NEW CITY | Unverified | - | - |
| 20-16-409-018-0000 | 340 W 61ST ST | Owned by City - | RS-3 | 20 ENGLEWOOD | Unverified | - | - |
| 20-16-411-035-0000 | 6050 S LA SALLE ST | Owned by City - | RS-3 | 20 ENGLEWOOD | Partially Verified | - | - |
| 20-16-209-013-0000 | 332 W 58TH ST | Owned by City - | RS-3 | 20 ENGLEWOOD | Unverified | - | - |
| 20-16-221-001-0000 | 5729 S LAFAYETTE AVE | Owned by City - | RS-3 | 20 WASHINGTON PARK | Partially Verified | - | - |
| 20-08-301-037-0000 | 5132 S LAFLIN ST | Owned by City - | RS-3 | 20 NEW CITY | Unverified | - | - |
| 20-08-313-039-0000 | 5338 S LAFLIN ST | Owned by City - | RS-3 | 20 NEW CITY | Unverified | - | - |
| 20-16-409-023-0000 | 328 W 61ST ST | Owned by City - | RS-3 | 20 ENGLEWOOD | Unverified | - | - |
| 20-08-404-008-0000 | 941 W 51ST ST | Owned by City - | RT-4 | 20 NEW CITY | Unverified | - | - |
| 20-16-219-013-0000 | 5769 S LA SALLE ST | Owned by City - | RS-3 | 20 ENGLEWOOD | Unverified | - | - |
| 20-09-112-007-0000 | 5013 S HALSTED ST | Owned by City - | B3-2 | 20 NEW CITY | Unverified | - | - |
| 20-08-303-015-0000 | 5125 S BISHOP ST | Owned by City - | RS-3 | 20 NEW CITY | Unverified | = | - |
| 20-22-229-022-0000 | 6610 S LANGLEY AVE | Owned by City - | RT-4 | 20 WOODLAWN | Partially Verified | = | - |
| 20-08-302-034-0000 | 5136 S BISHOP ST | Owned by City - | RS-3 | 20 NEW CITY | Unverified | - | - |
| 20-08-216-030-0000 | 5028 S CARPENTER ST | Owned by City - | RS-3 | 20 NEW CITY | Unverified | = | - |
| 20-16-409-034-0000 | 355 W 60TH PL | Owned by City - | RS-3 | 20 ENGLEWOOD | Unverified | - | - |
| 20-16-209-011-0000 | 336 W 58TH ST | Owned by City - | RS-3 | 20 ENGLEWOOD | Unverified | = | - |
| 20-16-220-010-0000 | 5757 S PERRY AVE | Owned by City - | RS-3 | 20 WASHINGTON PARK | Partially Verified | - | - |
| 20-16-218-041-0000 | 5800 S LA SALLE ST | Owned by City - | RS-3 | 20 ENGLEWOOD | Unverified | - | - |
| 20-22-402-007-0000 | 6721 S RHODES AVE | Owned by City - | RS-3 | 20 WOODLAWN | Partially Verified | - | - |
| 20-08-428-047-0000 | 5422 S HALSTED ST | Owned by City - | B3-2 | 20 NEW CITY | Unverified | - | - |
| 20-09-324-020-0000 | 721 W 54TH ST | Owned by City - | RS-3 | 20 NEW CITY | Unverified | - | - |
| 20-15-122-026-0000 | 5819 S PRAIRIE AVE | Owned by City - | RM-5 | 20 WASHINGTON PARK | Partially Verified | - | - |
| 20-16-218-047-0000 | 5824 S LA SALLE ST | Owned by City - | RS-3 | 20 ENGLEWOOD | Partially Verified | - | - |
| 20-08-417-006-0000 | 5313 S ABERDEEN ST | Owned by City - | RS-3 | 20 NEW CITY | Unverified | - | - |
| 20-08-319-007-0000 | 5417 S BISHOP ST | Owned by City - | RS-3 | 20 NEW CITY | Unverified | - | - |
| 20-08-419-013-0000 | 935 W 53RD ST | Owned by City - | RS-3 | 20 NEW CITY | Unverified | - | - |
| 20-08-422-027-0000 | 836 W 54TH ST | Owned by City - | RS-3 | 20 NEW CITY | Unverified | - | - |
| 20-16-405-013-0000 | 5925 S LA SALLE ST | Owned by City - | RS-3 | 20 ENGLEWOOD | Partially Verified | - | - |
| 20-09-316-009-0000 | 5323 S HALSTED ST | Owned by City - | C1-2 | 20 NEW CITY | Partially Verified | - | - |
| 20-15-306-020-0000 | 6004 S WABASH AVE | Owned by City - | RT-4 | 20 WASHINGTON PARK | Unverified | - | - |
| 20-08-216-043-0000 | 1042 W 51ST ST | Owned by City - | B3-2 | 20 NEW CITY | Unverified | - | - |
| 20-22-223-028-0000 | 6518 S COTTAGE GROVE AVE | Owned by City - | C1-2 | 20 WOODLAWN | Partially Verified | - | - |
| 20-16-221-028-0000 | 18 W 59TH ST | Owned by City - | RS-3 | 20 WASHINGTON PARK | Unverified | - | - |
| 20-16-102-080-0000 | 5640 S LOWE AVE | Owned by City - | RS-3 | 20 ENGLEWOOD | Unverified | - | - |
| 20-08-410-042-0000 | 5254 S CARPENTER ST | Owned by City - | RS-3 | 20 NEW CITY | Unverified | - | - |
| 20-08-215-007-0000 | 5017 S MAY ST | Owned by City - | RS-3 | 20 NEW CITY | Unverified | - | - |
| 20-08-430-010-0000 | 815 W 54TH PL | Owned by City - | RS-3 | 20 NEW CITY | Unverified | - | - |
| 20-22-222-028-0000 | 6512 S EVANS AVE 5252 S ABERDEEN ST | Owned by City - | RT-4 | 20 WOODLAWN | Partially Verified | - | - |
| 20-08-409-044-0000 | 359 W GARFIELD BLVD | Owned by City - | RS-3 | 20 NEW CITY | Unverified Unverified | - | - |
| 20-16-200-053-0000 20-08-215-037-0000 | | Owned by City - | RT-4 | 20 ENGLEWOOD | | - | - |
| | 5034 S ABERDEEN ST 5716 S WABASH AVE | Owned by City - | RS-3 RT-4 | 20 NEW CITY 20 WASHINGTON PARK | Partially Verified | - | - |
| 20-15-113-024-0000 20-08-215-003-0000 | 5007 S MAY ST | Owned by City - Owned by City - | RS-3 | 20 NEW CITY | Unverified Unverified | - | - |
| 20-16-102-081-0000 | 5642 S LOWE AVE | Owned by City - | RS-3 | 20 ENGLEWOOD | Unverified | | - |
| 20-08-121-047-0000 | 4954 S LOOMIS BLVD | Owned by City - | RT-4 | 20 NEW CITY | Unverified | | - |
| 20-08-422-022-0000 | 817 W 53RD PL | Owned by City - | RS-3 | 20 NEW CITY | Partially Verified | _ | |
| 20-09-324-023-0000 | 744 W 54TH PL | Owned by City - | RS-3 | 20 NEW CITY | Unverified | _ | _ |
| 20-08-214-037-0000 | 5034 S MAY ST | Owned by City - | RS-3 | 20 NEW CITY | Unverified | - | _ |
| 20-08-303-013-0000 | 5121 S BISHOP ST | Owned by City - | RS-3 | 20 NEW CITY | Unverified | - | - |
| 20-15-111-001-0000 | 5830 S WABASH AVE | Owned by City - | RT-4 | 20 WASHINGTON PARK | Partially Verified | - | - |
| 20-08-128-023-0000 | 5008 S ADA ST | Owned by City - | RS-3 | 20 NEW CITY | Unverified | - | - |
| 20-22-205-002-0000 | 639 E 63RD ST | Owned by City - | B3-3 | 20 WOODLAWN | Partially Verified | - | - |
| 20-22-403-001-0000 | 638 E 67TH ST | Owned by City - | RT-4 | 20 WOODLAWN | Partially Verified | - | - |
| 20-16-101-004-0000 | 703 W GARFIELD BLVD | Owned by City - | RT-4 | 20 ENGLEWOOD | Unverified | - | - |
| 20-16-219-017-0000 | 5807 S LA SALLE ST | Owned by City - | RS-3 | 20 ENGLEWOOD | Unverified | - | - |
| 20-08-122-033-0000 | 1340 W 50TH ST | Owned by City - | RT-4 | 20 NEW CITY | Unverified | - | - |
| 20-08-410-033-0000 | 5220 S CARPENTER ST | Owned by City - | RS-3 | 20 NEW CITY | Unverified | - | - |
| 20-08-405-012-0000 | 831 W 51ST ST | Owned by City - | RS-3 | 20 NEW CITY | Unverified | - | - |
| 20-09-112-004-0000 | 5007 S HALSTED ST | Owned by City - | B3-2 | 20 NEW CITY | Unverified | = | - |
| 20-08-214-041-0000 | 5046 S MAY ST | Owned by City - | RS-3 | 20 NEW CITY | Unverified | = | - |
| | 022 W F2DD CT | Owned by City - | RS-3 | 20 NEW CITY | Unverified | | _ |
| 20-08-419-014-0000 | 933 W 53RD ST | O Willed by City | | | | - | |
| 20-08-419-014-0000 20-08-405-009-0000 | 837 W 51ST ST | Owned by City - | RS-3 | 20 NEW CITY | Unverified | - | - |
| 20-08-405-009-0000 20-08-123-029-0000 | 837 W 51ST ST 1236 W 50TH ST | Owned by City - Owned by City - | RS-3 RS-3 | 20 NEW CITY 20 NEW CITY | Unverified | - | - |
| 20-08-405-009-0000 | 837 W 51ST ST 1236 W 50TH ST 6113 S STEWART AVE | Owned by City - | RS-3 | 20 NEW CITY | Unverified Partially Verified | - | - |
| 20-08-405-009-0000 20-08-123-029-0000 20-16-415-006-0000 20-08-125-045-0000 | 837 W 51ST ST 1236 W 50TH ST 6113 S STEWART AVE 1506 W 51ST ST | Owned by City - Owned by City - Owned by City - Owned by City - | RS-3 RS-3 RS-3 B3-2 | 20 NEW CITY 20 NEW CITY 20 ENGLEWOOD 20 NEW CITY | Unverified Partially Verified Unverified | - | - |
| 20-08-405-009-0000 20-08-123-029-0000 20-16-415-006-0000 20-08-125-045-0000 20-08-414-048-0000 | 837 W 51ST ST 1236 W 50TH ST 6113 S STEWART AVE 1506 W 51ST ST 5241 S GREEN ST | Owned by City - | RS-3 RS-3 RS-3 B3-2 RS-3 | 20 NEW CITY 20 NEW CITY 20 ENGLEWOOD 20 NEW CITY 20 NEW CITY | Unverified Partially Verified Unverified Unverified | - | - |
| 20-08-405-009-0000 20-08-123-029-0000 20-16-415-006-0000 20-08-125-045-0000 20-08-414-048-0000 20-22-402-016-0000 | 837 W 51ST ST 1236 W 50TH ST 6113 S STEWART AVE 1506 W 51ST ST 5241 S GREEN ST 6747 S RHODES AVE | Owned by City - | RS-3 RS-3 RS-3 B3-2 RS-3 | 20 NEW CITY 20 NEW CITY 20 ENGLEWOOD 20 NEW CITY 20 NEW CITY 20 WOODLAWN | Unverified Partially Verified Unverified Unverified Unverified | | - |
| 20-08-405-009-0000 20-08-123-029-0000 20-16-415-006-0000 20-08-125-045-0000 20-08-414-048-0000 20-22-402-016-0000 20-22-30-044-0000 | 837 W 51ST ST 1236 W 50TH ST 6113 S STEWART AVE 1506 W 51ST ST 5241 S GREEN ST 6747 S RHODES AVE 6648 S EVANS AVE | Owned by City - | RS-3 RS-3 RS-3 B3-2 RS-3 RS-3 B3-2 | 20 NEW CITY 20 NEW CITY 20 ENGLEWOOD 20 NEW CITY 20 NEW CITY 20 WOODLAWN 20 WOODLAWN | Unverified Partially Verified Unverified Unverified Unverified Unverified Unverified | | - |
| 20-08-405-009-0000 20-08-123-029-0000 20-16-415-006-0000 20-08-125-045-0000 20-08-114-048-0000 20-22-402-016-0000 20-22-30-044-0000 20-22-3109-027-0000 | 837 W 51ST ST 1236 W 50TH ST 6113 S STEWART AVE 1506 W 51ST ST 5241 S GREEN ST 6747 S RHODES AVE 6648 S EVANS AVE 6468 S UNIVERSITY AVE | Owned by City - | RS-3 RS-3 RS-3 B3-2 RS-3 RS-3 B3-2 B1-2 | 20 NEW CITY 20 NEW CITY 20 ENGLEWOOD 20 NEW CITY 20 NEW CITY 20 NEW CITY 20 WOODLAWN 20 WOODLAWN 20 WOODLAWN | Unverified Partially Verified Unverified Unverified Unverified Unverified Unverified Unverified | | - |
| 20-08-405-009-0000 20-08-123-029-0000 20-08-125-06-0000 20-08-125-045-0000 20-08-414-048-0000 20-22-402-016-0000 20-22-230-044-0000 20-23-109-027-0000 20-08-408-030-0000 | 837 W 51ST ST 1236 W 50TH ST 6113 S STEWART AVE 1506 W 51ST ST 5241 S GREEN ST 6747 S RHODES AVE 6648 S EVANS AVE 6648 S UNIVERSITY AVE 5214 S MAY ST | Owned by City | RS-3 RS-3 RS-3 B3-2 RS-3 RS-3 B3-2 B1-2 RS-3 | 20 NEW CITY 20 NEW CITY 20 ENGLEWOOD 20 NEW CITY 20 NEW CITY 20 WOODLAWN 20 WOODLAWN 20 WOODLAWN 20 WOODLAWN 20 NEW CITY | Unverified Partially Verified Unverified Unverified Unverified Unverified Unverified Unverified Unverified | | - |
| 20-08-405-009-0000 20-08-123-029-0000 20-08-125-006-0000 20-08-125-045-0000 20-08-414-048-0000 20-22-422-016-0000 20-22-30-044-0000 20-23-109-027-0000 20-08-408-030-0000 20-16-216-018-0000 | 837 W 51ST ST 1236 W 50TH ST 6113 S STEWART AVE 1506 W 51ST ST 5241 S GREEN ST 6747 S RHODES AVE 6648 S EVANS AVE 6648 S UNIVERSITY AVE 5214 S MAY ST 315 W 58TH ST | Owned by City | RS-3 RS-3 RS-3 B3-2 RS-3 RS-3 B3-2 B1-2 RS-3 RS-3 | 20 NEW CITY 20 NEW CITY 20 ENGLEWOOD 20 NEW CITY 20 NEW CITY 20 WOODLAWN 20 WOODLAWN 20 WOODLAWN 20 NEW CITY 20 NEW CITY 20 ENGLEWOOD | Unverified Partially Verified Unverified Unverified Unverified Unverified Unverified Unverified Unverified | | - |
| 20-08-405-009-0000 20-08-123-029-0000 20-08-125-005-0000 20-08-125-045-0000 20-08-414-048-0000 20-22-402-016-0000 20-22-3109-027-0000 20-08-408-030-0000 20-16-216-018-0000 20-08-422-043-0000 | 837 W 51ST ST 1236 W 50TH ST 6113 S STEWART AVE 1506 W 51ST ST 5241 S GREEN ST 6747 S RHODES AVE 6648 S EVANS AVE 6468 S UNIVERSITY AVE 5214 S MAY ST 315 W 58TH ST 5332 S HALSTED ST | Owned by City | RS-3 RS-3 RS-3 B3-2 RS-3 RS-3 B3-2 B1-2 RS-3 RS-3 C1-2 | 20 NEW CITY 20 NEW CITY 20 ENGLEWOOD 20 NEW CITY 20 NEW CITY 20 NEW CITY 20 WOODLAWN 20 WOODLAWN 20 WOODLAWN 20 NEW CITY 20 ENGLEWOOD 20 NEW CITY | Unverified Partially Verified Unverified | | |
| 20-08-405-009-0000 20-08-123-025-0000 20-08-125-05-0000 20-08-125-045-0000 20-08-125-045-0000 20-02-2402-016-0000 20-02-230-044-0000 20-02-3109-027-0000 20-08-408-030-0000 20-16-216-018-0000 20-08-402-043-0000 20-08-402-043-0000 | 837 W 51ST ST 1236 W 50TH ST 6113 S STEWART AVE 1506 W 51ST ST 5241 S GREEN ST 6747 S RHODES AVE 6648 S EVANS AVE 6468 S UNIVERSITY AVE 5214 S MAY ST 315 W 58TH ST 5352 S HALSTED ST 937 W 51ST PL | Owned by City | RS-3 RS-3 RS-3 B3-2 RS-3 RS-3 B3-2 B1-2 RS-3 RS-3 C1-2 RS-3 | 20 NEW CITY 20 NEW CITY 20 ENGLEWOOD 20 NEW CITY 20 NEW CITY 20 WOODLAWN 20 WOODLAWN 20 WOODLAWN 20 NEW CITY 20 ENGLEWOOD 20 NEW CITY 20 NEW CITY 20 NEW CITY 20 NEW CITY | Unverified Partially Verified Unverified Unverified Unverified Unverified Unverified Unverified Unverified Unverified Unverified Partially Verified Partially Verified | | |
| 20-08-405-009-0000 20-08-123-029-0000 20-08-125-045-0000 20-08-125-045-0000 20-08-414-048-0000 20-22-422-016-0000 20-22-3109-027-0000 20-23-109-027-0000 20-08-408-030-0000 20-16-216-018-0000 20-08-408-014-0000 20-08-408-014-0000 20-08-408-014-0000 20-08-408-014-0000 20-08-316-025-0000 | 837 W 51ST ST 1236 W 50TH ST 6113 S STEWART AVE 1506 W 51ST ST 5241 S GREEN ST 6747 S RHODES AVE 6648 S EVANS AVE 6648 S UNIVERSITY AVE 5214 S MAY ST 315 W 58TH ST 5352 S HALSTED ST 937 W 51ST PL 5308 S EMERALD AVE | Owned by City | RS-3 RS-3 RS-3 B3-2 RS-3 RS-3 B3-2 B1-2 RS-3 C1-2 RS-3 RS-3 | 20 NEW CITY 20 NEW CITY 20 ENGLEWOOD 20 NEW CITY 20 NODOLAWN 20 WOODLAWN 20 WOODLAWN 20 NEW CITY 20 NEW CITY 20 ENGLEWOOD 20 NEW CITY 20 NEW CITY 20 NEW CITY 20 NEW CITY | Unverified Partially Verified Unverified | | |
| 20-08-405-009-0000 20-08-123-029-0000 20-08-125-045-0000 20-08-1125-045-0000 20-08-414-048-0000 20-22-2402-016-0000 20-23-109-027-0000 20-08-408-030-0000 20-08-408-030-0000 20-08-408-030-0000 20-08-408-014-0000 20-08-408-014-0000 20-08-408-014-0000 20-08-408-014-0000 20-08-408-040000 | 837 W 51ST ST 1236 W 50TH ST 6113 S STEWART AVE 1506 W 51ST ST 5241 S GREEN ST 6747 S RHODES AVE 6648 S EVANS AVE 6468 S UNIVERSITY AVE 5214 S MAY ST 315 W 58TH ST 5352 S HALSTED ST 937 W 51ST PL 5338 S EMERALD AVE | Owned by City | RS-3 RS-3 RS-3 B3-2 RS-3 RS-3 B3-2 B1-2 RS-3 RS-3 C1-2 RS-3 RS-3 RS-3 | 20 NEW CITY 20 NEW CITY 20 ENGLEWOOD 20 NEW CITY 20 NEW CITY 20 WOODLAWN 20 WOODLAWN 20 WOODLAWN 20 NEW CITY 20 ENGLEWOOD 20 NEW CITY | Unverified Partially Verified Unverified | | |
| 20-08-405-009-0000 20-08-123-025-0000 20-08-125-045-0000 20-08-125-045-0000 20-08-125-045-0000 20-02-2402-016-0000 20-02-230-044-0000 20-02-3109-027-0000 20-08-408-030-0000 20-16-216-018-0000 20-08-402-043-0000 20-08-402-043-0000 20-08-425-043-0000 20-08-425-043-0000 20-08-425-043-0000 | 837 W 51ST ST 1236 W 50TH ST 6113 S STEWART AVE 1506 W 51ST ST 5241 S GREEN ST 6747 S RHODES AVE 6648 S EVANS AVE 6468 S UNIVERSITY AVE 5214 S MAY ST 315 W 58TH ST 5352 S HALSTED ST 937 W 51ST PL 5308 S EMERALD AVE 939 W 51ST ST 5406 S CARPENTER ST | Owned by City | RS-3 RS-3 RS-3 B3-2 RS-3 RS-3 B3-2 B1-2 RS-3 C1-2 RS-3 RS-3 RS-3 RS-3 | 20 NEW CITY 20 NEW CITY 20 ENGLEWOOD 20 NEW CITY 20 NEW CITY 20 WOODLAWN 20 WOODLAWN 20 WOODLAWN 20 NEW CITY 20 ENGLEWOOD 20 NEW CITY | Unverified Partially Verified Unverified Vnverified Unverified Unverified Unverified Unverified Unverified Unverified | | |
| 20-08-405-009-0000 20-08-123-029-0000 20-08-125-045-0000 20-08-125-045-0000 20-08-414-048-0000 20-22-422-016-0000 20-23-109-027-0000 20-23-109-027-0000 20-08-408-0000 20-08-408-0000 20-08-408-0000 20-08-408-0000 20-08-408-0000 20-08-408-0000 20-08-408-0000 20-08-408-0000 20-08-408-00000 20-08-408-000000 20-08-414-005-0000 20-08-414-005-0000 | 837 W 51ST ST 1236 W 50TH ST 6113 S STEWART AVE 1506 W 51ST ST 5241 S GREEN ST 6747 S RHODES AVE 6648 S EVANS AVE 6648 S EVANS AVE 5214 S MAY ST 315 W 58TH ST 3532 S HALSTED ST 937 W 51ST PL 5308 S EMERALD AVE 939 W 51ST ST 840 W 53RD ST | Owned by City | RS-3 RS-3 RS-3 B3-2 RS-3 RS-3 B3-2 B1-2 RS-3 RS-3 C1-2 RS-3 RS-3 RS-3 RS-3 | 20 NEW CITY 20 NEW CITY 20 ENGLEWOOD 20 NEW CITY 20 NODOLAWN 20 WOODLAWN 20 WOODLAWN 20 WOODLAWN 20 NEW CITY 20 ENGLEWOOD 20 NEW CITY | Unverified Partially Verified Unverified | | - |
| 20-08-405-009-0000 20-08-123-029-0000 20-08-125-045-0000 20-08-125-045-0000 20-08-414-048-0000 20-22-230-044-0000 20-22-310-9027-0000 20-08-408-030-0000 20-08-408-030-0000 20-08-408-030-0000 20-08-408-030-0000 20-08-408-030-0000 20-08-408-030-0000 20-08-408-030-0000 20-08-408-030-0000 20-08-408-030-0000 20-08-408-030-0000 20-08-408-00000 20-08-408-00000 20-08-408-00000 20-08-408-00000 | 837 W 51ST ST 1236 W 50TH ST 6113 S STEWART AVE 1506 W 51ST ST 5241 S GREEN ST 6747 S RHODES AVE 6648 S EVANS AVE 6648 S UNIVERSITY AVE 5214 S MAY ST 315 W 58TH ST 5352 S HALSTED ST 937 W 51ST PL 5308 S EMERALD AVE 939 W 51ST ST 5406 S CARPENTER ST 840 W 53RD ST 815 W 51ST ST | Owned by City | RS-3 RS-3 RS-3 RS-3 RS-3 RS-3 RS-3 C1-2 RS-3 RS-3 RS-3 RS-3 RS-3 RS-3 RS-3 RS-3 | 20 NEW CITY 20 NEW CITY 20 NEW CITY 20 ENGLEWOOD 20 NEW CITY 20 NEW CITY 20 WOODLAWN 20 WOODLAWN 20 WOODLAWN 20 NEW CITY 20 ENGLEWOOD 20 NEW CITY | Unverified Partially Verified Unverified | | |
| 20-08-405-009-0000 20-08-123-025-0000 20-08-125-045-0000 20-08-125-045-0000 20-08-125-045-0000 20-02-2402-016-0000 20-02-230-044-0000 20-02-230-044-0000 20-08-408-030-0000 20-16-216-018-0000 20-08-402-043-0000 20-08-402-043-0000 20-08-425-045-0000 20-08-445-018-0000 20-08-446-018-0000 20-08-446-018-0000 20-08-414-057-0000 20-08-415-018-0000 20-08-405-018-0000 | 837 W 51ST ST 1236 W 50TH ST 6113 S STEWART AVE 1506 W 51ST ST 5241 S GREEN ST 6747 S RHODES AVE 6648 S EVANS AVE 6468 S UNIVERSITY AVE 5214 S MAY ST 315 W 58TH ST 5352 S HALSTED ST 937 W 51ST PL 5308 S EMERALD AVE 939 W 51ST ST 5406 S CARPENTER ST 840 W 53RD ST 815 W 51ST ST 5149 S EMERALD AVE | Owned by City | RS-3 RS-3 RS-3 RS-3 RS-3 RS-3 RS-3 RS-3 | 20 NEW CITY 20 NEW CITY 20 ENGLEWOOD 20 NEW CITY 20 NEW CITY 20 WOODLAWN 20 WOODLAWN 20 WOODLAWN 20 NEW CITY 20 ENGLEWOOD 20 NEW CITY | Unverified Partially Verified Unverified | | - |
| 20-08-405-009-0000 20-08-123-029-0000 20-08-125-045-0000 20-08-125-045-0000 20-08-414-048-0000 20-28-420-116-0000 20-22-422-016-0000 20-23-109-027-0000 20-08-408-0000 20-16-216-018-0000 20-08-408-0010 20-08-408-0010 20-08-408-0000 20-08-408-0000 20-08-408-0000 20-08-408-0000 20-08-408-0000 20-08-408-0000 20-08-408-0010 20-08-408-0010 20-08-408-018-0000 20-08-408-018-0000 20-09-316-018-0000 20-09-316-018-0000 20-09-316-018-0000 | 837 W 51ST ST 1236 W 50TH ST 6113 S STEWART AVE 1506 W 51ST ST 5241 S GREEN ST 6747 S RHODES AVE 6648 S EVANS AVE 6648 S EVANS AVE 6468 S UNIVERSITY AVE 5214 S MAY ST 315 W 58TH ST 352 S HALSTED ST 937 W 51ST 51 5308 S EMERALD AVE 939 W 51ST ST 840 W 53RD ST 815 W 53RD ST 815 W 51ST ST 840 W 53RD ST 815 W 51ST ST 840 W 53RD ST | Owned by City | RS-3 RS-3 RS-3 RS-3 RS-3 RS-3 RS-3 C1-2 RS-3 RS-3 RS-3 RS-3 RS-3 RS-3 RS-3 RS-3 | 20 NEW CITY 20 NEW CITY 20 NEW CITY 20 ENGLEWOOD 20 NEW CITY 20 NEW CITY 20 WOODLAWN 20 WOODLAWN 20 WOODLAWN 20 NEW CITY 20 ENGLEWOOD 20 NEW CITY | Unverified Partially Verified Unverified | | - |
| 20-08-405-009-0000 20-08-123-029-0000 20-08-125-045-0000 20-08-125-045-0000 20-08-414-048-0000 20-22-422-016-0000 20-23-109-027-0000 20-23-109-027-0000 20-08-408-030-0000 20-08-425-024-0000 20-08-406-014-0000 20-08-404-009-0000 20-08-405-018-0000 20-08-405-018-0000 20-08-405-018-0000 20-08-405-018-0000 20-08-405-018-0000 20-08-405-018-0000 20-09-311-017-0000 20-09-311-017-0000 20-09-311-028-0000 20-09-311-028-0000 | 837 W 51ST ST 1236 W 50TH ST 6113 S STEWART AVE 1506 W 51ST ST 5241 S GREEN ST 6747 S RHODES AVE 6648 S EVANS AVE 6648 S EVANS AVE 6648 S EVANS AVE 5214 S MAY ST 315 W 58TH ST 3532 S HALSTED ST 937 W 51ST PL 5308 S EMERALD AVE 939 W 51ST ST 5406 S CARPENTER ST 840 W 53RD ST 815 W 51ST ST 5149 S EMERALD AVE 5316 S EMERALD AVE 6429 S EVANS AVE | Owned by City | RS-3 RS-3 RS-3 RS-3 RS-3 RS-3 C1-2 RS-3 C1-2 RS-3 RT-4 RS-3 RT-4 RS-3 RS-3 RS-3 RS-3 RS-3 RS-3 RS-3 RS-3 | 20 NEW CITY 20 NEW CITY 20 NEW CITY 20 ENGLEWOOD 20 NEW CITY 20 NEW CITY 20 WOODLAWN 20 WOODLAWN 20 NEW CITY | Unverified Partially Verified Unverified Partially Verified Partially Verified | | - |
| 20-08-405-009-0000 20-08-123-029-0000 20-08-125-045-0000 20-08-125-045-0000 20-08-414-048-0000 20-28-420-116-0000 20-22-422-016-0000 20-23-109-027-0000 20-08-408-0000 20-16-216-018-0000 20-08-408-0010 20-08-408-0010 20-08-408-0000 20-08-408-0000 20-08-408-0000 20-08-408-0000 20-08-408-0000 20-08-408-0000 20-08-408-0010 20-08-408-0010 20-08-408-018-0000 20-08-408-018-0000 20-09-316-018-0000 20-09-316-018-0000 20-09-316-018-0000 | 837 W 51ST ST 1236 W 50TH ST 6113 S STEWART AVE 1506 W 51ST ST 5241 S GREEN ST 6747 S RHODES AVE 6648 S EVANS AVE 6648 S EVANS AVE 6468 S UNIVERSITY AVE 5214 S MAY ST 315 W 58TH ST 352 S HALSTED ST 937 W 51ST 51 5308 S EMERALD AVE 939 W 51ST ST 840 W 53RD ST 815 W 53RD ST 815 W 51ST ST 840 W 53RD ST 815 W 51ST ST 840 W 53RD ST | Owned by City | RS-3 RS-3 RS-3 RS-3 RS-3 RS-3 RS-3 C1-2 RS-3 RS-3 RS-3 RS-3 RS-3 RS-3 RS-3 RS-3 | 20 NEW CITY 20 NEW CITY 20 NEW CITY 20 ENGLEWOOD 20 NEW CITY 20 NEW CITY 20 WOODLAWN 20 WOODLAWN 20 WOODLAWN 20 NEW CITY 20 ENGLEWOOD 20 NEW CITY | Unverified Partially Verified Unverified | | - |
| 20-08-405-009-0000 20-08-123-029-0000 20-08-125-045-0000 20-08-125-045-0000 20-08-414-048-0000 20-28-420-16-6-0000 20-22-422-016-0000 20-22-30-044-0000 20-23-109-027-0000 20-08-408-030-0000 20-08-422-043-0000 20-08-408-014-0000 20-09-316-025-0000 20-08-405-0000 20-08-405-010-0000 20-08-405-010-0000 20-08-405-010-0000 20-08-410-107-0000 20-09-316-028-0000 20-09-316-028-0000 20-09-310-020-0000 20-09-310-020-0000 20-09-310-022-00000 20-09-310-022-00000 20-09-310-022-00000 20-09-310-022-00000 | 837 W 51ST ST 1236 W 50TH ST 6113 S STEWART AVE 1506 W 51ST ST 5241 S GREEN ST 6747 S RHODES AVE 6648 S EVANS AVE 6648 S EVANS AVE 5745 S W 58TH ST 315 W 58TH ST 315 W 58TH ST 3532 S HALSTED ST 937 W 51ST 51 5308 S EMERALD AVE 939 W 51ST ST 840 W 53RD ST 815 W 53RD ST 815 W 51ST ST 840 W 53RD ST 815 W 51ST ST 549 S EMERALD AVE 5316 S HALSTED ST | Owned by City | RS-3 RS-3 RS-3 RS-3 RS-3 RS-3 RS-3 C1-2 RS-3 RS-3 RS-3 RS-3 RS-3 RS-3 RS-3 RS-3 | 20 NEW CITY 20 NEW CITY 20 ENGLEWOOD 20 NEW CITY 20 NEW CITY 20 NEW CITY 20 WOODLAWN 20 WOODLAWN 20 WOODLAWN 20 NEW CITY 20 ENGLEWOOD 20 NEW CITY | Unverified Partially Verified Unverified Partially Verified | | - |
| 20-08-405-009-0000 20-08-123-025-0000 20-08-123-005-0000 20-08-125-045-0000 20-08-125-045-0000 20-08-140-048-0000 20-22-230-044-0000 20-22-230-044-0000 20-16-216-018-0000 20-08-408-030-0000 20-08-402-043-0000 20-08-422-043-0000 20-08-425-025-0000 20-08-414-057-0000 20-08-414-057-0000 20-08-415-025-0000 20-08-316-025-0000 20-08-316-025-0000 20-08-316-025-0000 20-08-316-025-0000 20-08-316-025-0000 20-09-316-028-0000 20-09-316-028-0000 20-09-316-028-0000 20-09-316-028-0000 | 837 W 51ST ST 1236 W 50TH ST 6113 S STEWART AVE 1506 W 51ST ST 5241 S GREEN ST 6747 S RHODES AVE 6648 S EVANS AVE 6468 S UNIVERSITY AVE 5214 S MAY ST 315 W 58TH ST 5352 S HALSTED ST 937 W 51ST PL 5308 S EMERALD AVE 939 W 51ST ST 5406 S CARPENTER ST 840 W 53RD ST 815 W 51ST ST 5149 S EMERALD AVE 9316 S EMERALD AVE 9429 S EVANS AVE 5102 S UNION AVE | Owned by City | RS-3 RS-3 RS-3 RS-3 RS-3 RS-3 RS-3 RS-3 | 20 NEW CITY 20 NEW CITY 20 ENGLEWOOD 20 NEW CITY 20 NEW CITY 20 WOODLAWN 20 WOODLAWN 20 WOODLAWN 20 NEW CITY 20 ENGLEWOOD 20 NEW CITY | Unverified Partially Verified Unverified | | |
| 20-08-405-009-0000 20-08-123-022-0000 20-08-125-045-0000 20-08-125-045-0000 20-08-141-048-0000 20-22-402-016-0000 20-22-30-044-0000 20-22-30-044-0000 20-16-216-018-0000 20-16-216-018-0000 20-08-408-030-0000 20-08-406-014-0000 20-09-316-025-0000 20-08-414-057-0000 20-08-414-057-0000 20-09-301-017-0000 20-09-301-017-0000 20-09-301-017-0000 20-09-301-017-0000 20-09-301-017-0000 20-09-301-017-0000 20-09-301-017-0000 20-09-301-017-0000 20-09-301-017-0000 20-09-301-017-0000 20-09-301-017-0000 20-09-301-017-0000 | 837 W 51ST ST 1236 W 50TH ST 6113 S STEWART AVE 1506 W 51ST ST 5241 S GREEN ST 6747 S RHODES AVE 6648 S EVANS AVE 6648 S EVANS AVE 6648 S EVANS AVE 5214 S MAY ST 315 W 58TH ST 3532 S HALSTED ST 937 W 51ST PL 5308 S EMERALD AVE 939 W 51ST ST 5406 S CARPENTER ST 840 W 53RD ST 815 W 53RD ST 5149 S EMERALD AVE 5212 S EMERALD AVE 522 S EMERALD AVE 523 S EMERALD AVE 523 S EMERALD AVE 524 S EMERALD AVE 525 S EMERALD AVE 525 S EMERALD AVE 525 S EMERALD AVE 525 S UNION AVE 5102 S UNION AVE 5516 S HALSTED ST 857 W 49TH PL | Owned by City | RS-3 RS-3 RS-3 RS-3 RS-3 RS-3 RS-3 RS-3 | 20 NEW CITY 20 NEW CITY 20 ENGLEWOOD 20 NEW CITY 20 NEW CITY 20 NEW CITY 20 WOODLAWN 20 WOODLAWN 20 WOODLAWN 20 WOODLAWN 20 NEW CITY 20 ENGLEWOOD 20 NEW CITY 20 WOODLAWN 20 NEW CITY 20 ENGLEWOOD 20 NEW CITY | Unverified Partially Verified Unverified Partially Verified Unverified Unverified | | - |
| 20-08-405-009-0000 20-08-123-025-0000 20-08-125-045-0000 20-08-125-045-0000 20-08-125-045-0000 20-08-126-045-0000 20-22-220-016-0000 20-22-230-044-0000 20-22-330-0027-0000 20-08-408-030-0000 20-08-422-043-0000 20-08-422-043-0000 20-08-425-025-0000 20-08-440-009-0000 20-08-414-057-0000 20-08-415-025-0000 20-09-316-028-0000 20-09-316-028-0000 20-09-310-027-0000 20-09-316-028-0000 20-09-316-028-0000 20-09-316-028-0000 20-09-316-028-0000 20-09-316-028-0000 20-09-316-028-0000 20-08-213-001-0000 20-08-213-001-0000 | 837 W 51ST ST 1236 W 50TH ST 6113 S STEWART AVE 1506 W 51ST ST 5241 S GREEN ST 6747 S RHODES AVE 6648 S EVANS AVE 6468 S EVANS AVE 5468 S EVANS AVE 5512 S HALSTED ST 937 W 51ST PL 5308 S EMERALD AVE 939 W 51ST ST 5406 S CARPENTER ST 840 W 53RD ST 815 W 51ST ST 5149 S EMERALD AVE 949 S EMERALD AVE 9516 S HALSTED ST 9510 NION AVE 9516 S HALSTED ST 957 W 49TH PL 957 W 57TH ST | Owned by City | RS-3 RS-3 RS-3 RS-3 RS-3 RS-3 RS-3 RS-3 | 20 NEW CITY 20 NEW CITY 20 ENGLEWOOD 20 NEW CITY 20 NEW CITY 20 WOODLAWN 20 WOODLAWN 20 WOODLAWN 20 NEW CITY 20 ENGLEWOOD 20 NEW CITY | Unverified Partially Verified Unverified Partially Verified Partially Verified Unverified | | - |
| 20-08-405-009-0000 20-08-123-029-0000 20-08-125-045-0000 20-08-125-045-0000 20-08-414-048-0000 20-28-420-116-0000 20-22-422-016-0000 20-23-109-027-0000 20-23-109-027-0000 20-08-408-0000 20-08-408-0000 20-08-408-0010-0000 20-08-408-0000 20-08-408-0000 20-08-408-0010-0000 20-08-408-0010-0000 20-08-408-0010-0000 20-08-408-0010-0000 20-08-410-0000 20-09-310-028-0000 20-09-310-028-0000 20-09-310-028-0000 20-09-310-022-0000 20-09-310-022-0000 20-09-310-022-0000 20-09-310-022-0000 20-09-310-022-0000 20-09-310-020-0000 20-09-310-020-0000 20-09-310-020-0000 20-08-213-001-00000 20-08-213-001-00000 20-08-213-001-00000 20-08-213-001-00000 | 837 W 51ST ST 1236 W 50TH ST 6113 S STEWART AVE 1506 W 51ST ST 5241 S GREEN ST 6747 S RHODES AVE 6648 S EVANS AVE 6648 S EVANS AVE 6468 S UNIVERSITY AVE 5214 S MAY ST 315 W 58TH ST 315 W 58TH ST 5352 S HALSTED ST 937 W 51ST 51 5308 S EMERALD AVE 939 W 51ST ST 840 W 53RD ST 815 W 51ST ST 840 W 53RD ST 815 W 51ST ST 1549 S EMERALD AVE 5316 S EMERALD AVE 5316 S EMERALD AVE 5316 S EMERALD AVE 5316 S HALSTED ST 537 W 49TH PL 820 W 50TH ST 5404 S LAFLIN ST | Owned by City | RS-3 RS-3 RS-3 RS-3 RS-3 RS-3 RS-3 C1-2 RS-3 RS-3 RS-3 RS-3 RS-3 RS-3 RS-3 RS-3 | 20 NEW CITY 20 NEW CITY 20 NEW CITY 20 ENGLEWOOD 20 NEW CITY 20 NEW CITY 20 WOODLAWN 20 WOODLAWN 20 WOODLAWN 20 NEW CITY 20 ENGLEWOOD 20 NEW CITY | Unverified Partially Verified Unverified Partially Verified Unverified Unverified Unverified Partially Verified Unverified Partially Verified Unverified | | - |
| 20-08-405-009-0000 20-08-123-022-0000 20-08-125-045-0000 20-08-125-045-0000 20-08-125-045-0000 20-02-2402-016-0000 20-02-2402-016-0000 20-02-230-044-0000 20-02-230-044-0000 20-08-408-030-0000 20-16-216-018-0000 20-08-406-014-0000 20-09-316-025-0000 20-08-414-057-0000 20-08-414-057-0000 20-08-416-018-0000 20-09-301-017-0000 20-09-301-017-0000 20-09-301-017-0000 20-09-301-017-0000 20-09-301-017-0000 20-09-316-028-0000 20-09-316-028-0000 20-08-213-001-0000 20-08-213-001-0000 20-08-213-001-0000 20-08-213-001-0000 20-08-213-001-0000 20-08-213-001-0000 20-08-213-001-0000 20-08-213-001-0000 20-08-213-001-0000 20-08-317-021-0000 | 837 W 51ST ST 1236 W 50TH ST 6113 S STEWART AVE 1506 W 51ST ST 5241 S GREEN ST 6747 S RHODES AVE 6648 S EVANS AVE 6648 S EVANS AVE 6648 S UNIVERSITY AVE 5214 S MAY ST 315 W 58TH ST 335 S HALSTED ST 937 W 51ST PL 5308 S EMERALD AVE 939 W 51ST ST 5406 S CARPENTER ST 840 W 53RD ST 815 W 53RD ST 5149 S EMERALD AVE 5316 S HALSTED ST 517 S S S S S S S S S S S S S S S S S S S | Owned by City | RS-3 RS-3 RS-3 RS-3 RS-3 RS-3 RS-3 RS-3 | 20 NEW CITY 20 NEW CITY 20 NEW CITY 20 ENGLEWOOD 20 NEW CITY 20 NEW CITY 20 WOODLAWN 20 WOODLAWN 20 WOODLAWN 20 WOODLAWN 20 NEW CITY 20 ENGLEWOOD 20 NEW CITY | Unverified Partially Verified Unverified Partially Verified Unverified Partially Verified Unverified Unverified Unverified Unverified | | - |
| 20-08-405-009-0000 20-08-123-025-0000 20-08-125-045-0000 20-08-125-045-0000 20-08-125-045-0000 20-08-125-045-0000 20-28-13-046-0000 20-22-330-044-0000 20-23-109-027-0000 20-08-408-030-0000 20-08-422-043-0000 20-08-422-043-0000 20-08-425-025-0000 20-08-445-025-0000 20-08-445-018-0000 20-08-414-057-0000 20-08-415-018-0000 20-09-316-028-0000 20-09-316-028-0000 20-08-213-031-032-0000 20-08-213-031-032-0000 20-08-213-034-0000 20-08-213-034-0000 20-08-213-034-0000 20-08-213-034-0000 20-08-213-034-0000 20-08-317-021-0000 20-08-317-021-0000 20-08-318-035-0000 20-08-318-035-0000 20-08-318-035-0000 20-08-318-035-0000 20-08-318-035-0000 20-08-318-035-0000 | 837 W 51ST ST 1236 W 50TH ST 6113 S STEWART AVE 1506 W 51ST ST 5241 S GREEN ST 6747 S RHODES AVE 6648 S EVANS AVE 6648 S EVANS AVE 6468 S UNIVERSITY AVE 5214 S MAY ST 315 W 58TH ST 5352 S HALSTED ST 937 W 51ST PL 5308 S EMERALD AVE 939 W 51ST ST 5406 S CARPENTER ST 840 W 53RD ST 815 W 51ST ST 5149 S EMERALD AVE 516 S HALSTED ST 519 S EVANS AVE 5102 S UNION AVE 5516 S HALSTED ST 857 W 49TH PL 820 W 50TH ST 5404 S LAFLIN ST 5411 S CARPENTER ST 5424 S LAFLIN ST 5311 S CARPENTER ST 5311 S CARPENTER ST 5311 S CARPENTER ST | Owned by City | RS-3 RS-3 RS-3 RS-3 RS-3 RS-3 RS-3 RS-3 | 20 NEW CITY 20 NEW CITY 20 ENGLEWOOD 20 NEW CITY 20 NEW CITY 20 WOODLAWN 20 WOODLAWN 20 WOODLAWN 20 NEW CITY 20 ENGLEWOOD 20 NEW CITY | Unverified Partially Verified Unverified Partially Verified Unverified Unverified Unverified Unverified Unverified Unverified | | - |
| 20-08-405-009-0000 20-08-123-029-0000 20-08-125-045-0000 20-08-125-045-0000 20-08-414-048-0000 20-28-420-16-6-0000 20-22-422-016-0000 20-22-30-044-0000 20-23-109-027-0000 20-08-408-0000 20-08-408-0000 20-08-408-0010-0000 20-08-408-0010-0000 20-08-408-009-0000 20-08-408-0010-0000 20-08-408-0010-0000 20-08-408-0010-0000 20-08-408-0000 20-08-418-005-0000 20-08-213-001-0000 20-08-213-001-0000 20-08-213-001-0000 20-08-313-001-0000 20-08-313-001-0000 20-08-313-001-0000 20-08-313-001-0000 20-08-313-001-0000 20-08-313-001-0000 20-08-313-001-0000 20-08-313-001-0000 20-08-313-001-0000 20-08-313-001-0000 20-08-313-001-0000 20-08-313-001-0000 20-08-313-001-0000 20-08-313-001-0000 20-08-313-001-0000 20-08-313-001-0000 20-08-313-001-0000 20-08-313-001-0000 20-08-313-00000 20-08-314-002-0000 | 837 W 51ST ST 1236 W 50TH ST 1236 W 50TH ST 1236 W 50TH ST 1236 W 51ST ST 5241 S GREEN ST 5747 S RHODES AVE 6648 S EVANS AVE 6468 S UNIVERSITY AVE 5214 S MAY ST 315 W 58TH ST 5352 S HALSTED ST 937 W 51ST PL 5308 S EMERALD AVE 939 W 51ST ST 5406 S CARPENTER ST 840 W 53RD ST 815 W 51ST ST 5149 S EMERALD AVE 516 S EMERALD AVE 517 W 49TH PL 820 W 50TH ST 5404 S LAFLIN ST 5311 S CARPENTER ST 5404 S LAFLIN ST 5311 S CARPENTER ST 5404 S LAFLIN ST 5311 S CARPENTER ST 5404 S LAFLIN ST 5313 S THROOP ST 5555 W GARFIELD BLVD 5500 S ABERDEEN ST | Owned by City | RS-3 RS-3 RS-3 RS-3 RS-3 RS-3 RS-3 RS-3 | 20 NEW CITY 20 NEW CITY 20 ENGLEWOOD 20 NEW CITY 20 NEW CITY 20 NEW CITY 20 WOODLAWN 20 WOODLAWN 20 WOODLAWN 20 NEW CITY 20 ENGLEWOOD 20 NEW CITY | Unverified Partially Verified Unverified Partially Verified Unverified Unverified Partially Verified Unverified Partially Verified Unverified Partially Verified Unverified Unverified Unverified Unverified Unverified Unverified Unverified Unverified Unverified | | - |
| 20-08-405-009-0000 20-08-123-029-0000 20-08-123-005-0000 20-08-125-045-0000 20-08-414-048-0000 20-28-420-16-6-0000 20-22-422-016-00000 20-23-109-027-0000 20-23-109-027-0000 20-08-408-0000 20-08-408-0000 20-08-408-0000 20-08-408-0000 20-08-408-0000 20-08-408-0010-0000 20-08-408-0010-0000 20-08-408-0010-0000 20-08-408-0000 20-08-418-005-0000 20-08-213-0010-0000 20-08-213-001-0000 20-08-213-001-0000 20-08-316-028-0000 20-08-316-028-0000 20-08-318-00000 20-08-318-0010-0000 20-08-318-0010-0000 20-08-318-005-00000 20-08-318-005-00000 20-08-318-005-00000 20-08-318-005-00000 20-08-318-005-00000 20-08-318-005-00000 20-08-318-005-00000 20-08-318-005-00000 20-08-318-005-00000 20-08-318-005-00000 20-08-318-005-00000 20-08-318-005-00000 20-08-318-005-00000 20-08-318-005-00000 20-08-318-005-00000 20-08-418-005-00000 20-08-418-005-00000 20-08-418-005-00000 20-08-418-005-00000 20-08-418-005-00000 | 837 W 51ST ST 1236 W 50TH ST 6113 S STEWART AVE 1506 W 51ST ST 5241 S GREEN ST 6747 S RHODES AVE 6648 S EVANS AVE 6648 S EVANS AVE 6648 S EVANS AVE 5214 S MAY ST 315 W 58TH ST 315 W 58TH ST 315 W 51ST PL 5308 S EMERALD AVE 939 W 51ST ST 5406 S CARPENTER ST 840 W 53RD ST 815 W 51ST ST 5149 S EMERALD AVE 5212 S UNION AVE 5102 S UNION AVE 5102 S UNION AVE 5103 S EMERALD ST 857 W 49TH PL 820 W 50TH ST 5311 S CARPENTER ST 5321 S CARPENTER ST 5321 S EMERALD AVE 6429 S EVANS AVE 5102 S UNION AVE 5103 EMERALD ST 5115 S HALSTEO ST 857 W 49TH PL 820 W 50TH ST 5311 S CARPENTER ST 5322 S EMERALD AVE 4803 S THROOP ST 655 W GARFIELD BLVD 5200 S ABERDEEN ST 5719 S LAFAYETTE AVE | Owned by City | RS-3 RS-3 RS-3 RS-3 RS-3 RS-3 RS-3 RS-3 | 20 NEW CITY 20 NEW CITY 20 ENGLEWOOD 20 NEW CITY 20 NEW CITY 20 NEW CITY 20 WOODLAWN 20 WOODLAWN 20 WOODLAWN 20 NEW CITY 20 ENGLEWOOD 20 NEW CITY 20 N | Unverified Partially Verified Unverified Partially Verified Unverified | | - |
| 20-08-405-009-0000 20-08-123-029-0000 20-08-125-045-0000 20-08-125-045-0000 20-08-125-045-0000 20-02-240-2016-0000 20-22-230-044-0000 20-22-230-044-0000 20-16-216-018-0000 20-16-216-018-0000 20-08-402-043-0000 20-08-402-043-0000 20-08-414-052-0000 20-08-414-057-0000 20-08-415-051-0000 20-09-316-025-0000 20-09-316-025-0000 20-09-316-025-0000 20-09-316-025-0000 20-09-316-025-0000 20-09-316-028-0000 20-09-316-028-0000 20-09-316-028-0000 20-09-316-028-0000 20-09-316-028-0000 20-08-131-301-0000 20-08-131-301-0000 20-08-131-301-0000 20-08-131-0000 20-08-131-0000 20-08-114-002-0000 20-08-114-002-0000 20-08-114-002-0000 20-16-102-006-0000 20-08-1215-006-0000 20-08-1215-006-0000 20-08-1215-006-0000 20-08-1215-006-0000 20-08-1215-006-0000 20-08-1215-006-0000 | 837 W 51ST ST 1236 W 50TH ST 6113 S STEWART AVE 1506 W 51ST ST 5241 S GREEN ST 6747 S RHODES AVE 6648 S EVANS AVE 6648 S EVANS AVE 6468 S UNIVERSITY AVE 5214 S MAY ST 315 W 58TH ST 335 S HALSTED ST 937 W 51ST PL 5308 S EMERALD AVE 939 W 51ST ST 5406 S CARPENTER ST 840 W 53RD ST 815 W 53RD ST 5149 S EMERALD AVE 5316 S TAPPENTER ST 5311 S CARPENTER ST 5321 S EMERALD AVE 4803 S THROOP ST 655 W GARRIELD BLVD 5200 S ABERDEEN ST 5719 S LAFAYETTE AVE 642 W GARRIELD BLVD | Owned by City | RS-3 RS-3 RS-3 RS-3 RS-3 RS-3 RS-3 RS-3 | 20 NEW CITY 20 NEW CITY 20 NEW CITY 20 ENGLEWOOD 20 NEW CITY 20 NEW CITY 20 WOODLAWN 20 WOODLAWN 20 WOODLAWN 20 WOODLAWN 20 NEW CITY 20 ENGLEWOOD 20 NEW CITY | Unverified Partially Verified Unverified Partially Verified Unverified | | - |
| 20-08-405-009-0000 20-08-123-029-0000 20-08-125-045-0000 20-08-125-045-0000 20-08-414-048-0000 20-28-410-016-0000 20-22-22-016-0000 20-22-230-044-0000 20-23-109-027-0000 20-16-216-018-0000 20-08-422-043-0000 20-08-422-043-0000 20-08-422-043-0000 20-08-425-00000 20-08-414-057-0000 20-08-415-018-0000 20-09-316-025-0000 20-08-131-017-0000 20-09-316-028-0000 20-08-213-031-0000 20-08-213-031-0000 20-08-213-031-0000 20-08-213-031-0000 20-08-213-031-0000 20-08-213-031-0000 20-08-213-031-0000 20-08-213-031-0000 20-08-213-031-0000 20-08-213-031-0000 20-08-213-031-0000 20-08-213-031-0000 20-08-213-031-0000 20-08-213-031-0000 20-08-213-031-0000 20-08-213-031-0000 20-08-213-031-0000 20-08-213-031-0000 20-08-213-031-0000 20-08-213-031-0000 20-08-213-031-0000 20-08-213-031-0000 20-08-213-0010000 20-08-213-0010000 20-08-213-0010000 20-08-213-0010000 20-08-213-0010000 20-08-213-0010000 20-08-213-0010000 20-08-213-0010000 | 837 W 51ST ST 1236 W 50TH ST 6113 S STEWART AVE 1506 W 51ST ST 5241 S GREEN ST 6747 S RHODES AVE 6648 S EVANS AVE 6648 S EVANS AVE 6468 S UNIVERSITY AVE 5214 S MAY ST 315 W 58TH ST 5352 S HALSTED ST 937 W 51ST PL 5308 S EMERALD AVE 939 W 51ST ST 5406 S CARPENTER ST 840 W 53RD ST 815 W 51ST ST 5149 S EMERALD AVE 5316 S HALSTED ST 5311 S CARPENTER ST 5404 S LAFLIN ST 5311 S CARPENTER ST 5422 S EMERALD AVE 4803 S THROOP ST 555 W GARFIELD BLVD 5500 S ABERDEEN ST 5719 S LAFAYETTE AVE 642 W GARFIELD BLVD 610 W 54TH PL | Owned by City | RS-3 RS-3 RS-3 RS-3 RS-3 RS-3 RS-3 RS-3 | 20 NEW CITY 20 WOODLAWN 20 WOODLAWN 20 WOODLAWN 20 WOODLAWN 20 NEW CITY 20 ENGLEWOOD 20 NEW CITY | Unverified Partially Verified Unverified Partially Verified Unverified | | - |
| 20-08-405-009-0000 20-08-123-022-0000 20-08-125-045-0000 20-08-125-045-0000 20-08-125-045-0000 20-28-129-044-0000 20-22-230-044-0000 20-22-230-044-0000 20-18-18-018-0000 20-18-18-018-0000 20-08-408-018-0000 20-08-408-018-0000 20-08-408-018-0000 20-08-408-018-0000 20-08-408-018-0000 20-08-408-018-0000 20-09-316-028-0000 20-09-310-018-0000 20-09-310-018-0000 20-09-310-018-0000 20-09-310-018-0000 20-09-310-018-0000 20-09-310-018-0000 20-09-310-018-0000 20-09-310-018-0000 20-08-13-030-0000 20-08-13-030-0000 20-08-13-030-0000 20-08-13-030-0000 20-08-13-030-0000 20-08-13-030-0000 20-08-13-030-0000 20-08-13-030-0000 20-08-13-0000 20-08-13-00000 20-08-13-00000 20-08-13-00000 20-08-13-00000 20-08-13-00000 20-08-13-00000 20-08-13-00000 20-08-13-00000 20-08-13-0000000 20-08-13-00000000 20-08-13-00000000000000000000000000000000 | 837 W 51ST ST 1236 W 50TH ST 6113 S STEWART AVE 1506 W 51ST ST 5241 S GREEN ST 6747 S RHODES AVE 6648 S EVANS AVE 6648 S EVANS AVE 6648 S EVANS AVE 5214 S MAY ST 315 W 58TH ST 315 W 58TH ST 337 W 51ST PL 5308 S EMERALD AVE 939 W 51ST ST 5406 S CARPENTER ST 840 W 53RD ST 815 W 51ST ST 5149 S EMERALD AVE 6429 S EVANS AVE 6429 S EVANS AVE 5102 S UNION AVE 5102 S UNION AVE 5103 S EMERALD AVE 6429 S EVANS AVE 5103 S UNION AVE 5104 S EMERALD AVE 6429 S EVANS AVE 5105 S HALSTED ST 857 W 49TH PL 820 W 50TH ST 5311 S CARPENTER ST 5232 S EMERALD AVE 64303 S THROOP ST 655 W GARFIELD BLVD 6500 S ABERDEEN ST 5719 S LAFAVETTE AVE 642 W GARFIELD BLVD 610 W 54TH PL 824 W 54TH PL | Owned by City | RS-3 RS-3 RS-3 RS-3 RS-3 RS-3 RS-3 RS-3 | 20 NEW CITY 20 NEW CITY 20 NEW CITY 20 ENGLEWOOD 20 NEW CITY 20 NEW CITY 20 NOODLAWN 20 WOODLAWN 20 WOODLAWN 20 WOODLAWN 20 NEW CITY 20 ENGLEWOOD 20 NEW CITY 20 ENGLEWOOD 20 NEW CITY | Unverified Partially Verified Unverified Partially Verified Unverified Partially Verified Unverified Partially Verified Unverified | | |
| 20-08-405-009-0000 20-08-123-029-0000 20-08-125-045-0000 20-08-125-045-0000 20-08-125-045-0000 20-08-125-045-0000 20-22-220-044-0000 20-22-230-044-0000 20-22-230-044-0000 20-16-216-018-0000 20-08-402-043-0000 20-08-402-043-0000 20-08-414-057-0000 20-08-414-057-0000 20-08-416-051-0000 20-09-316-025-0000 20-09-316-025-0000 20-09-310-025-0000 20-09-310-025-0000 20-09-310-025-0000 20-09-310-025-0000 20-09-310-025-0000 20-09-310-025-0000 20-09-310-025-0000 20-09-310-025-0000 20-09-310-025-0000 20-09-310-025-0000 20-08-13-031-0000 20-08-13-031-0000 20-08-13-0000 20-08-14-007-0000 20-08-14-007-0000 20-08-14-007-0000 20-08-14-007-0000 20-08-14-007-0000 20-08-14-007-0000 20-08-14-007-0000 20-08-14-007-0000 20-08-14-007-0000 20-08-14-007-0000 20-08-14-007-0000 20-08-125-006-0000 20-08-428-035-0000 20-08-325-014-0000 20-08-325-014-0000 20-08-325-014-0000 20-08-325-014-0000 20-08-325-014-0000 | 837 W 51ST ST 1236 W 50TH ST 6113 S STEWART AVE 1506 W 51ST ST 5241 S GREEN ST 6747 S RHODES AVE 6648 S EVANS AVE 6648 S EVANS AVE 6648 S EVANS AVE 5214 S MAY ST 315 W 58TH ST 5352 S HALSTED ST 937 W 51ST PL 5308 S EMERALD AVE 939 W 51ST ST 5406 S CARPENTER ST 840 W 53RD ST 815 W 53RD ST 815 W 53RD ST 5149 S EMERALD AVE 5316 S TAN 49TH PL 820 W 50TH ST 5341 S CARPENTER ST 5322 S EMERALD AVE 4803 S THROOP ST 655 W GARFIELD BLVD 5200 S ABERDEEN ST 5719 S LAFAYETTE AVE 642 W GARRIELD BLVD 610 W 54TH PL 824 W 54TH PL 824 W 54TH PL | Owned by City | RS-3 RS-3 RS-3 RS-3 RS-3 RS-3 RS-3 RS-3 | 20 NEW CITY 20 WOODLAWN 20 WOODLAWN 20 WOODLAWN 20 WOODLAWN 20 NEW CITY 20 ENGLEWOOD 20 NEW CITY | Unverified Partially Verified Unverified Partially Verified Unverified Partially Verified Unverified | | |
| 20-08-405-009-0000 20-08-123-029-0000 20-08-125-045-0000 20-08-125-045-0000 20-08-414-048-0000 20-28-412-045-0000 20-22-420-016-0000 20-22-330-044-0000 20-23-109-027-0000 20-16-216-018-0000 20-08-422-043-0000 20-08-422-043-0000 20-08-422-043-0000 20-08-425-025-0000 20-08-414-057-0000 20-08-414-057-0000 20-09-316-028-0000 20-09-316-028-0000 20-08-137-021-0000 20-08-131-031-0000 20-08-131-031-0000 20-08-131-031-0000 20-08-131-031-0000 20-08-131-031-0000 20-08-131-031-0000 20-08-131-031-0000 20-08-131-031-0000 20-08-131-031-0000 20-08-131-031-0000 20-08-131-031-0000 20-08-131-031-0000 20-08-131-031-0000 20-08-131-031-0000 20-08-131-031-0000 20-08-131-031-0000 20-08-131-031-0000 20-08-231-031-0000 20-08-231-031-0000 20-08-231-031-0000 20-08-325-014-0000 20-08-325-014-0000 20-08-325-014-0000 20-08-325-014-0000 20-08-325-014-0000 20-08-325-014-0000 20-08-325-014-0000 20-08-325-014-0000 20-08-325-014-0000 20-08-325-014-0000 20-08-325-014-0000 20-08-325-014-0000 20-08-325-014-0000 | 837 W 51ST ST 1236 W 50TH ST 1236 W 50TH ST 1236 W 50TH ST 1236 W 51ST ST 5241 S GREEN ST 5747 S RHODES AVE 6648 S EVANS AVE 6468 S UNIVERSITY AVE 5214 S MAY ST 315 W 58TH ST 5352 S HALSTED ST 937 W 51ST PL 5308 S EMERALD AVE 939 W 51ST ST 5406 S CARPENTER ST 840 W 53RD ST 815 W 51ST ST 5149 S EMERALD AVE 939 W 51ST ST 5149 S EMERALD AVE 5316 S EMERALD AVE 5318 S TAMPON TO 5516 S HALSTED ST 5514 S ALFLIN ST 5311 S CARPENTER ST 5404 S LAFLIN ST 5311 S CARPENTER ST 5522 S EMERALD AVE 4803 S THROOP ST 655 W GARFIELD BLVD 5200 S ABERDEEN ST 5719 S LAFAYETTE AVE 642 W GARFIELD BLVD 610 W 54TH PL 824 W 54TH PL 8280 S MAY ST 6010 S WABASH AVE | Owned by City | RS-3 RS-3 RS-3 RS-3 RS-3 RS-3 RS-3 RS-3 | 20 NEW CITY 20 NEW CITY 20 ENGLEWOOD 20 NEW CITY 20 NEW CITY 20 NEW CITY 20 WOODLAWN 20 WOODLAWN 20 WOODLAWN 20 NEW CITY 20 ENGLEWOOD 20 NEW CITY 20 N | Unverified Partially Verified Unverified Partially Verified Unverified Partially Verified Unverified | | |
| 20-08-405-009-0000 20-08-123-022-0000 20-08-125-045-0000 20-08-125-045-0000 20-08-125-045-0000 20-22-2402-016-0000 20-22-230-044-0000 20-22-310-9027-0000 20-16-216-018-0000 20-16-216-018-0000 20-08-406-014-0000 20-09-316-025-0000 20-08-418-057-0000 20-08-418-057-0000 20-08-418-057-0000 20-09-310-018-0000 20-09-310-018-0000 20-09-310-018-0000 20-09-310-018-0000 20-09-310-018-0000 20-09-310-018-0000 20-09-310-018-0000 20-09-310-018-0000 20-09-310-018-0000 20-09-310-018-0000 20-09-310-018-018-018-018-018-018-018-018-018-0 | 837 W 51ST ST 1236 W 50TH ST 6113 S STEWART AVE 1506 W 51ST ST 5241 S GREEN ST 6747 S RHODES AVE 6648 S EVANS AVE 6648 S EVANS AVE 6648 S EVANS AVE 5214 S MAY ST 315 W 58TH ST 315 W 58TH ST 937 W 51ST PL 5308 S EMERALD AVE 939 W 51ST ST 5406 S CARPENTER ST 840 W 53RD ST 815 W 53RD ST 815 W 53RD ST 5149 S EMERALD AVE 6429 S EVANS AVE 6429 S EVANS AVE 5102 S UNION AVE 5102 S UNION AVE 5103 S HALSTED ST 857 W 49TH PL 820 W 50TH ST 5311 S CARPENTER ST 5315 S EMERALD AVE 6429 S EVANS AVE 5102 S UNION AVE 5103 S HALSTED ST 857 W 49TH PL 820 W 50TH ST 5311 S CARPENTER ST 5325 S EMERALD AVE 6429 S EVANS AVE 6420 S EMERALD AVE 6420 M 54TH PL 8420 M 54TH PL 8420 M 54TH PL 8430 S THAROP ST 655 W GARFIELD BLVD 610 W 54TH PL 8420 M 54TH PL 8430 S MAY ST 610 S WABASH AVE 6818 S EVANS AVE | Owned by City | RS-3 RS-3 RS-3 RS-3 RS-3 RS-3 RS-3 RS-3 | 20 NEW CITY 20 WOODLAWN 20 WOODLAWN 20 WOODLAWN 20 WOODLAWN 20 WOODLAWN 20 NEW CITY 20 ENGLEWOOD 20 NEW CITY 20 NE | Unverified Partially Verified Unverified Partially Verified Unverified Partially Verified Unverified Partially Verified Unverified | | - |
| 20-08-405-009-0000 20-08-123-025-0000 20-08-125-045-0000 20-08-125-045-0000 20-08-125-045-0000 20-28-20-2016-0000 20-22-230-044-0000 20-22-3109-027-0000 20-16-216-018-0000 20-16-216-018-0000 20-08-422-043-0000 20-08-422-043-0000 20-08-425-025-0000 20-08-414-057-0000 20-08-414-057-0000 20-08-416-018-0000 20-09-316-025-0000 20-08-317-021-0000 20-08-317-021-0000 20-08-317-021-0000 20-08-317-021-0000 20-08-317-021-0000 20-08-317-021-0000 20-08-318-005-0000 20-08-317-021-0000 20-08-317-021-0000 20-08-317-021-0000 20-08-317-021-0000 20-08-317-021-0000 20-08-317-021-0000 20-08-317-021-0000 20-08-317-021-0000 20-08-317-021-0000 20-08-317-021-0000 20-08-317-021-0000 20-08-317-021-0000 20-08-317-021-0000 20-08-317-021-0000 20-08-317-021-0000 20-08-317-021-0000 20-08-317-021-0000 20-08-317-021-0000 20-08-317-021-0000 20-08-317-021-0000 20-08-317-021-0000 20-08-317-021-0000 20-08-317-021-0000 | 837 W 51ST ST 1236 W 50TH ST 6113 S STEWART AVE 1506 W 51ST ST 5241 S GREEN ST 6747 S RHODES AVE 6648 S EVANS AVE 6648 S EVANS AVE 6648 S EVANS AVE 5214 S MAY ST 315 W 58TH ST 5352 S HALSTED ST 937 W 51ST PL 5308 S EMERALD AVE 939 W 51ST ST 5406 S CARPENTER ST 840 W 53RD ST 815 W 53RD ST 815 W 53RD ST 815 W 53RD ST 5149 S EMERALD AVE 5316 S EMERALD AVE 5317 W 49TH PL 820 W 50TH ST 5340 S LAFLIN ST 5311 S CARPENTER ST 5322 S EMERALD AVE 4803 S THROOP ST 555 W GARFIELD BLVD 5200 S ABERDEEN ST 5719 S LAFAYETTE AVE 642 W GARRIELD BLVD 610 W 54TH PL 824 W 54TH PL 824 W 54TH PL 828 S EVANS AVE 6318 S EVANS AVE 6318 S EVANS AVE | Owned by City | RS-3 RS-3 RS-3 RS-3 RS-3 RS-3 RS-3 RS-3 | 20 NEW CITY 20 WOODLAWN 20 WOODLAWN 20 WOODLAWN 20 NEW CITY 20 ENGLEWOOD 20 NEW CITY 20 NE | Unverified Verified | | - |
| 20-08-405-009-0000 20-08-123-022-0000 20-08-125-045-0000 20-08-125-045-0000 20-08-125-045-0000 20-22-2402-016-0000 20-22-230-044-0000 20-22-310-9027-0000 20-16-216-018-0000 20-16-216-018-0000 20-08-406-014-0000 20-09-316-025-0000 20-08-418-057-0000 20-08-418-057-0000 20-08-418-057-0000 20-09-310-018-0000 20-09-310-018-0000 20-09-310-018-0000 20-09-310-018-0000 20-09-310-018-0000 20-09-310-018-0000 20-09-310-018-0000 20-09-310-018-0000 20-09-310-018-0000 20-09-310-018-0000 20-09-310-018-018-018-018-018-018-018-018-018-0 | 837 W 51ST ST 1236 W 50TH ST 6113 S STEWART AVE 1506 W 51ST ST 5241 S GREEN ST 6747 S RHODES AVE 6648 S EVANS AVE 6648 S EVANS AVE 6648 S EVANS AVE 5214 S MAY ST 315 W 58TH ST 315 W 58TH ST 937 W 51ST PL 5308 S EMERALD AVE 939 W 51ST ST 5406 S CARPENTER ST 840 W 53RD ST 815 W 53RD ST 815 W 53RD ST 5149 S EMERALD AVE 6429 S EVANS AVE 6429 S EVANS AVE 5102 S UNION AVE 5102 S UNION AVE 5103 S HALSTED ST 857 W 49TH PL 820 W 50TH ST 5311 S CARPENTER ST 5315 S EMERALD AVE 6429 S EVANS AVE 5102 S UNION AVE 5103 S HALSTED ST 857 W 49TH PL 820 W 50TH ST 5311 S CARPENTER ST 5325 S EMERALD AVE 6429 S EVANS AVE 6420 S EMERALD AVE 6420 M 54TH PL 8420 M 54TH PL 8420 M 54TH PL 8430 S THAROP ST 655 W GARFIELD BLVD 610 W 54TH PL 8420 M 54TH PL 8430 S MAY ST 610 S WABASH AVE 6818 S EVANS AVE | Owned by City | RS-3 RS-3 RS-3 RS-3 RS-3 RS-3 RS-3 RS-3 | 20 NEW CITY 20 WOODLAWN 20 WOODLAWN 20 WOODLAWN 20 WOODLAWN 20 WOODLAWN 20 NEW CITY 20 ENGLEWOOD 20 NEW CITY 20 NE | Unverified Partially Verified Unverified Partially Verified Unverified Partially Verified Unverified Partially Verified Unverified | | - |

| 20-08-409-001-0000 | 5201 S MAY ST | Owned by City - | RS-3 | 20 NEW CITY | Unverified | |
|------------------------------------------|--------------------------------------------|------------------------------------|--------------|-----------------------------------|------------------------------------------|-------------|
| 20-08-403-011-0000 | 5113 S CARPENTER ST | Owned by City - | B3-2 | 20 NEW CITY | Unverified | - |
| 20-08-404-012-0000 20-16-412-025-0000 | 931 W 51ST ST 6069 S LA SALLE ST | Owned by City - Owned by City - | RT-4 RS-3 | 20 NEW CITY 20 ENGLEWOOD | Unverified Unverified | - |
| 20-15-105-009-0000 | 219 E 55TH PL | Owned by City - | RM-5 | 20 WASHINGTON PARK | Partially Verified | |
| 20-15-111-004-0000 | 5610 S CALUMET AVE | Owned by City - | RM-5 | 20 WASHINGTON PARK | Partially Verified | - |
| 20-08-417-007-0000 | 5315 S ABERDEEN ST | Owned by City - | RS-3 | 20 NEW CITY | Unverified | |
| 20-08-125-031-0000 | 5028 S LAFLIN ST | Owned by City - | RT-4 | 20 NEW CITY | Unverified | - |
| 20-14-318-013-0000 | 1148 E 63RD ST | Owned by City - | PD 723 | 20 WOODLAWN | Partially Verified | 7/28/2005 - |
| 20-08-407-029-0000 | 826 W 52ND ST | Owned by City - | RS-3 | 20 NEW CITY | Unverified | - |
| 20-08-314-032-0000 | 5314 S BISHOP ST | Owned by City - | RS-3 | 20 NEW CITY | Unverified | - |
| 20-07-230-036-0000 | 5044 S ASHLAND AVE | Owned by City - Owned by City - | B3-2 RS-3 | 20 NEW CITY | Unverified Partially Verified | - |
| 20-16-220-013-0000 20-08-426-025-0000 | 5765 S PERRY AVE 5424 S MORGAN ST | Owned by City - | RS-3 | 20 WASHINGTON PARK 20 NEW CITY | Unverified | |
| 20-08-405-005-0000 | 847 W 51ST ST | Owned by City - | RS-3 | 20 NEW CITY | Partially Verified | |
| 20-08-125-042-0000 | 1512 W 51ST ST | Owned by City - | B3-2 | 20 NEW CITY | Unverified | _ |
| 20-16-220-024-0000 | 5825 S PERRY AVE | Owned by City - | RS-3 | 20 WASHINGTON PARK | Partially Verified | - |
| 20-16-200-010-0000 | 5529 S STEWART AVE | Owned by City - | RS-3 | 20 ENGLEWOOD | Unverified | |
| 20-09-317-013-0000 | 5333 S EMERALD AVE | Owned by City - | RS-3 | 20 NEW CITY | Partially Verified | - |
| 20-16-219-042-0000 | 5754 S PERRY AVE | Owned by City - | M1-1 | 20 WASHINGTON PARK | Unverified | - |
| 20-16-113-006-0000 20-16-200-007-0000 | 5715 S EMERALD AVE 5527 S STEWART AVE | Owned by City - | RS-3 RS-3 | 20 ENGLEWOOD 20 ENGLEWOOD | Partially Verified Unverified | - |
| 20-08-124-042-0000 | 5042 S JUSTINE ST | Owned by City - Owned by City - | RT-4 | 20 NEW CITY | Unverified | |
| 20-08-121-043-0000 | 1412 W 50TH ST | Owned by City - | RT-4 | 20 NEW CITY | Unverified | _ |
| 20-08-218-024-0000 | 911 W 50TH ST | Owned by City - | RS-3 | 20 NEW CITY | Unverified | |
| 20-08-111-002-0000 | 4803 S BISHOP ST | Owned by City - | RT-4 | 20 NEW CITY | Unverified | |
| 20-08-405-030-0000 | 828 W 51ST PL | Owned by City - | RS-3 | 20 NEW CITY | Unverified | |
| 20-09-301-006-0000 | 5121 S EMERALD AVE | Owned by City - | RS-3 | 20 NEW CITY | Unverified | |
| 20-08-306-001-0000 | 1259 W 51ST ST | Owned by City - | B3-2 | 20 NEW CITY | Unverified | - |
| 20-16-412-011-0000 | 6031 S LA SALLE ST 5432 S LOOMIS BLVD | Owned by City - | RS-3 | 20 ENGLEWOOD | Partially Verified | - |
| 20-08-319-031-0000 20-15-312-026-0000 | 6257 S STATE ST | Owned by City - Owned by City - | RT-4 C1-2 | 20 NEW CITY 20 WASHINGTON PARK | Partially Verified Unverified | |
| 20-09-316-034-0000 | 5332 S EMERALD AVE | Owned by City - | RS-3 | 20 NEW CITY | Unverified | |
| 20-15-111-002-0000 | 5609 S CALUMET AVE | Owned by City - | RM-5 | 20 WASHINGTON PARK | Partially Verified | _ |
| 20-16-402-016-0000 | 352 W 60TH ST | Owned by City - | RS-3 | 20 ENGLEWOOD | Unverified | - |
| 20-08-214-045-0000 | 1142 W 51ST ST | Owned by City - | B3-2 | 20 NEW CITY | Unverified | |
| 20-08-113-052-0000 | 4802 S THROOP ST | Owned by City - | RS-3 | 20 NEW CITY | Unverified | - |
| 20-08-116-023-0000 | 4910 S JUSTINE ST | Owned by City - | RT-4 | 20 NEW CITY | Unverified | - |
| 20-08-302-026-0000 | 5114 S BISHOP ST | Owned by City - | RS-3 | 20 NEW CITY | Unverified | - |
| 20-09-113-028-0000 20-15-306-018-0000 | 5032 S UNION AVE 19 E 60TH ST | Owned by City - Owned by City - | RS-3 RT-4 | 20 NEW CITY 20 WASHINGTON PARK | Unverified Unverified | - |
| 20-08-214-022-0000 | 1148 W 51ST ST | Owned by City - | B3-2 | 20 NEW CITY | Unverified | |
| 20-15-305-006-0000 | 5915 S CALUMET AVE | Owned by City - | RM-5 | 20 WASHINGTON PARK | Partially Verified | _ |
| 20-16-212-006-0000 | 5719 S WENTWORTH AVE | Owned by City - | C1-1 | 20 ENGLEWOOD | Partially Verified | - |
| 20-09-328-019-0000 | 5440 S UNION AVE | Owned by City - | RS-3 | 20 NEW CITY | Unverified | |
| 20-16-100-018-0000 | 5603 S HALSTED ST | Owned by City - | C2-2 | 20 ENGLEWOOD | Unverified | |
| 20-09-324-008-0000 | 747 W 54TH ST | Owned by City - | RS-3 | 20 NEW CITY | Partially Verified | |
| 20-08-416-020-0000 | 5351 S MAY ST | Owned by City - | RS-3 | 20 NEW CITY | Unverified | - |
| 20-15-113-021-0000 20-08-403-028-0000 | 5707 S WABASH AVE 5100 S CARPENTER ST | Owned by City - Owned by City - | RT-4 B3-2 | 20 WASHINGTON PARK 20 NEW CITY | Partially Verified Partially Verified | - |
| 20-16-102-003-0000 | 655 W GARFIELD BLVD | Owned by City - | RT-4 | 20 ENGLEWOOD | Unverified | |
| 20-08-302-017-0000 | 5139 S LAFLIN ST | Owned by City - | RS-3 | 20 NEW CITY | Unverified | _ |
| 20-08-407-013-0000 | 823 W 51ST PL | Owned by City - | RS-3 | 20 NEW CITY | Unverified | - |
| 20-09-316-037-0000 | 5340 S EMERALD AVE | Owned by City - | RS-3 | 20 NEW CITY | Partially Verified | |
| 20-16-219-050-0000 | 146 W 59TH ST | Owned by City - | RS-3 | 20 ENGLEWOOD | Partially Verified | |
| 20-08-407-017-0000 | 856 W 52ND ST | Owned by City - | RS-3 | 20 NEW CITY | Unverified | - |
| 20-08-216-026-0000 | 5018 S CARPENTER ST | Owned by City - | RS-3 | 20 NEW CITY | Unverified | - |
| 20-08-407-025-0000 20-08-124-023-0000 | 838 W 52ND ST 5053 S ASHLAND AVE | Owned by City - Owned by City - | RS-3 B3-2 | 20 NEW CITY 20 NEW CITY | Partially Verified Unverified | - |
| 20-08-407-012-0000 | 825 W 51ST PL | Owned by City - | RS-3 | 20 NEW CITY | Unverified | |
| 20-08-428-044-0000 | 5416 S HALSTED ST | Owned by City - | B3-2 | 20 NEW CITY | Unverified | |
| 20-08-430-008-0000 | 821 W 54TH PL | Owned by City - | RS-3 | 20 NEW CITY | Unverified | |
| 20-15-306-009-0000 | 6029 S STATE ST | Owned by City - | B1-2 | 20 WASHINGTON PARK | Unverified | |
| 20-16-404-031-0000 | 5936 S LA SALLE ST | Owned by City - | RS-3 | 20 ENGLEWOOD | Partially Verified | - |
| 20-15-308-010-0000 20-08-216-002-0000 | 6014 S INDIANA AVE | Owned by City - | RM-5 | 20 WASHINGTON PARK 20 NEW CITY | Unverified | - |
| 20-16-115-008-0000 | 5003 S ABERDEEN ST 5717 S LOWE AVE | Owned by City - Owned by City - | RS-3 RS-3 | 20 NEW CITY 20 ENGLEWOOD | Unverified Partially Verified | - |
| 20-08-405-014-0000 | 825 W 51ST ST | Owned by City - | RS-3 | 20 NEW CITY | Unverified | |
| 20-08-117-022-0000 | 4910 S LAFLIN ST | Owned by City - | RT-4 | 20 NEW CITY | Unverified | _ |
| 20-08-123-030-0000 | 1234 W 50TH ST | Owned by City - | RS-3 | 20 NEW CITY | Unverified | |
| 20-16-415-013-0000 | 350 W 61ST PL | Owned by City - | RS-3 | 20 ENGLEWOOD | Partially Verified | |
| 20-16-101-047-0000 | 5540 S UNION AVE | Owned by City - | RS-3 | 20 ENGLEWOOD | Unverified | - |
| 20-15-307-001-0000 | 6001 S WABASH AVE | Owned by City - | RT-4 | 20 WASHINGTON PARK | Unverified | - |
| 20-15-301-003-0000 20-16-412-037-0000 | 5915 S WABASH AVE 6005 S LA SALLE ST | Owned by City - Owned by City - | RT-4 | 20 WASHINGTON PARK | Unverified Unverified | - |
| 20-16-412-037-0000 | 5803 S LA SALLE ST | Owned by City - | RS-3 RS-3 | 20 ENGLEWOOD 20 ENGLEWOOD | Partially Verified | |
| 20-22-205-024-0000 | 6314 S LANGLEY AVE | Owned by City - | RT-4 | 20 WOODLAWN | Unverified | - |
| 20-08-216-005-0000 | 5011 S ABERDEEN ST | Owned by City - | RS-3 | 20 NEW CITY | Unverified | _ |
| 20-22-227-032-0000 | 6616 S ST LAWRENCE AVE | Owned by City - | RT-4 | 20 WOODLAWN | Unverified | - |
| 20-08-417-005-0000 | 5311 S ABERDEEN ST | Owned by City - | RS-3 | 20 NEW CITY | Unverified | |
| 20-16-102-001-0000 | 659 W GARFIELD BLVD | Owned by City - | RT-4 | 20 ENGLEWOOD | Unverified | |
| 20-08-414-039-0000 | 5213 S GREEN ST | Owned by City - | RS-3 | 20 NEW CITY | Unverified | - |
| 20-22-104-009-0000 | 6633 S STATE ST | Owned by City - | C1-2 RS-3 | 20 GREATER GRAND CROSSING | Unverified Partially Verified | - |
| 20-16-405-041-0000 20-08-409-046-0000 | 5920 S LAFAYETTE AVE 5256 S ABERDEEN ST | Owned by City - Owned by City - | RS-3 RS-3 | 20 WASHINGTON PARK 20 NEW CITY | Unverified | - |
| 20-15-303-007-0000 | 5913 S INDIANA AVE | Owned by City - | RM-5 | 20 WASHINGTON PARK | Unverified | - |
| 20-08-303-018-0000 | 5133 S BISHOP ST | Owned by City - | RS-3 | 20 NEW CITY | Unverified | - |
| 20-08-407-034-0000 | 814 W 52ND ST | Owned by City - | RS-3 | 20 NEW CITY | Unverified | - |
| 20-16-406-035-0000 | 5926 S STATE ST | Owned by City - | C1-2 | 20 WASHINGTON PARK | Unverified | - |
| 20-08-428-049-0000 | 811 W 54TH ST | Owned by City - | B3-2 | 20 NEW CITY | Unverified | - |
| 20-16-218-040-0000 | 5768 S LA SALLE ST | Owned by City - | RS-3 | 20 ENGLEWOOD | Unverified | - |
| 20-09-111-015-0000 | 735 W 49TH PL | Owned by City - | RS-3 RS-3 | 20 NEW CITY 20 NEW CITY | Partially Verified | - |
| 20-09-316-026-0000 20-08-217-014-0000 | 5312 S EMERALD AVE 5035 S CARPENTER ST | Owned by City - Owned by City - | RS-3 | 20 NEW CITY 20 NEW CITY | Unverified Unverified | |
| 20-09-308-033-0000 | 5234 S EMERALD AVE | Owned by City - | RS-3 | 20 NEW CITY | Unverified | |
| 20-08-124-047-0000 | 1534 W 51ST ST | Owned by City - | B3-2 | 20 NEW CITY | Unverified | _ |
| 20-16-218-050-0000 | 5830 S LA SALLE ST | Owned by City - | RS-3 | 20 ENGLEWOOD | Partially Verified | |
| 20-16-415-008-0000 | 6121 S STEWART AVE | Owned by City - | RS-3 | 20 ENGLEWOOD | Partially Verified | - |
| 20-22-206-002-0000 | 707 E 63RD ST | Owned by City - | B3-3 | 20 WOODLAWN | Partially Verified | - |
| 20-08-409-045-0000 | 5254 S ABERDEEN ST | Owned by City - | RS-3 | 20 NEW CITY | Unverified | - |
| 20-22-402-004-0000 | 6715 S RHODES AVE | Owned by City - | RS-3 | 20 WOODLAWN | Partially Verified | - |

| 20-16-219-024-0000 | | | | | | | | |
|-------------------------------------------------------------------------------------------------------------------------------------------------------------------------------------------------------------------------------------------------------------------------------------------------------------------------------------------------------------------------------------------------------------------------------------------------------------------------------------------------------------------------------------------------------------------------------------------------------------------------------------------------------------------------------------------------------------------------------------------------------------------------------------------------------------------------------------------------------------------------------------------------------------------------------------------------------------------------------------------------------------------------------------------------------------------------------------------------------------------------------------------------------------------------------------------------------------------------------------------------------|----------------------------------------------------------------------------------------------------------------------------------------------------------------------------------------------------------------------------------------------------------------------------------------------------------------------------------------------------------------------------------------------------------------------------------------------------------------------------------------------------------------------------------------------------------------------------------------------------------------------------------------------------------------------------------------------------------------------------------------------------------------------------------------------------------------------------------------------------------------------------------------------------------------------------------------------------------------------------------------------------------------------------------------------------------------------------------------------------------------------------------------------------------------------------------------------------------------------------------------------------------------------------------------------------------------------------------------------------------------------------------------------------------------------------------------------------------------------------------------------------------------------------------|-------------------------------------------------------------------------------------------------------------------------------------------------------------------------------------------------------------------------------------------------------------------------------------------------------------------------------------------------------------------------------------------------------------------------------------------------------------------------------------------------------------------------------------------------------------------------------------------------------------------------------------------------------------------------------------------------------------------------------------------------------------------------------------------------------------------------------------------------------------------------------------------------------------------------------------------------------------------------------------------------------------------------------------------------------------------------------------------------------------------------------------------------------------------------------------------------------------------------------------------------------------------------------------------------------------------------------------------------------------------------------------------------------------------------------------------------------------------------------------------------------------------------------------------------------------------------------------------------------------------------------------------------------------------------------------------------------------------------------------------------|----------------------------------------------------------|-----------------------------------------------------------------------------------------------------------------------------------------------------------------------------------------------------------------------------|--------------------------------------------------------------------------------------------------------------------------------------------------------------------------------------------------------------------------------------------------------------------------------------------------------------------------------------------------------------------------------------------------------------------------------------------------------------------------------------------------------------------------------------------------------------------------------------------------------------------------------------------------------------------------------------------------------------------------------------------------------------------------------------------------------------------------------------------------------------------------------------------------------------------------------------------------------------------------------------------------------------------------------------------------------------------------------------------------------------------------------------------------------------------------------------------------------------------------------------------------------------------------------------------------------------------------------------------------------------------------------------------------------------------------------------------------------------------------------------------------------------------------------------------------------------------------------------------------------------------------------------------------------------------------------------------------------------------------------------------------------------------------------------------------------------------------------------------------------------------------------------------------------------------------------------------------------------------------------------------------------------------------------------------------------------------------------------------------------------------------------|-----------------------------------------------------------------------------------------------------------------------------------------------------------------------------------------------------------------------------------------------------------------------------------------------------------------------------------------------------------------------------------------------------------------------------------------------------------------------------------------------------------------------------------------------------------------------------------------------------------------------------------------------------------------------------------------------------------------------------------------------------------------------------------------------------------------------------------------------------------------------------------|---------------------------------------|---|
| | 5825 S LA SALLE ST | Owned by City | - | RS-3 | 20 ENGLEWOOD | Unverified | - | - |
| 20-15-304-025-0000 | 5915 S CALUMET AVE | Owned by City | - | RM-5 | 20 WASHINGTON PARK | Partially Verified | - | - |
| 20-15-124-023-0000 | 5828 S DR MARTIN LUTHER KING JR DR | Owned by City | - | RM-5 | 20 WASHINGTON PARK | Partially Verified | - | - |
| 20-08-216-024-0000 | 5012 S CARPENTER ST | | - | RS-3 | 20 NEW CITY | Unverified | _ | _ |
| 20-08-309-044-0000 | 5258 S LAFLIN ST | | | RS-3 | 20 NEW CITY | Unverified | _ | _ |
| 20-16-102-002-0000 | 657 W GARFIELD BLVD | | _ | RT-4 | 20 ENGLEWOOD | Unverified | | |
| | | Owned by city | - | | | | - | - |
| 20-09-111-032-0000 | 704 W 50TH ST | Owned by City | - | RS-3 | 20 NEW CITY | Unverified | - | - |
| 20-17-207-011-0000 | 5545 S GREEN ST | Owned by City | - | RS-3 | 20 ENGLEWOOD | Partially Verified | - | - |
| 20-15-124-001-0000 | 5810 S CALUMET AVE | Owned by City | - | RM-5 | 20 WASHINGTON PARK | Partially Verified | - | - |
| 20-08-116-025-0000 | 4914 S JUSTINE ST | Owned by City | - | RT-4 | 20 NEW CITY | Unverified | - | - |
| 20-15-312-020-0000 | 6241 S STATE ST | Owned by City | - | C1-2 | 20 WASHINGTON PARK | Unverified | = | - |
| 20-16-218-031-0000 | 5744 S LA SALLE ST | Owned by City | - | RS-3 | 20 ENGLEWOOD | Partially Verified | - | - |
| 20-21-210-025-0000 | 6544 S YALE AVE | Owned by City | - | RT-4 | 20 ENGLEWOOD | Partially Verified | - | - |
| 20-08-217-038-0000 | 1022 W 51ST ST | | _ | B3-2 | 20 NEW CITY | Unverified | _ | _ |
| 20-09-316-007-0000 | 5317 S HALSTED ST | Owned by City | _ | C1-2 | 20 NEW CITY | Unverified | _ | _ |
| 20-15-116-004-0000 | | | | RM-5 | 20 WASHINGTON PARK | | | |
| | 5717 S INDIANA AVE | Owned by City | - | | | Partially Verified | - | - |
| 20-17-217-031-0000 | 5434 S ABERDEEN ST | Owned by City | - | RS-3 | 20 NEW CITY | Partially Verified | - | - |
| 20-16-409-024-0000 | 324 W 61ST ST | | - | RS-3 | 20 ENGLEWOOD | Partially Verified | - | - |
| 20-16-212-005-0000 | 5717 S WENTWORTH AVE | Owned by City | - | C1-1 | 20 ENGLEWOOD | Partially Verified | - | - |
| 20-08-407-021-0000 | 846 W 52ND ST | Owned by City | - | RS-3 | 20 NEW CITY | Unverified | - | - |
| 20-08-428-042-0000 | 5408 S HALSTED ST | Owned by City | - | B3-2 | 20 NEW CITY | Unverified | - | - |
| 20-08-419-037-0000 | 5304 S PEORIA ST | Owned by City | - | RS-3 | 20 NEW CITY | Unverified | - | _ |
| 20-08-426-029-0000 | 5440 S MORGAN ST | Owned by City | _ | RS-3 | 20 NEW CITY | Unverified | _ | _ |
| 20-08-315-008-0000 | 5315 S BISHOP ST | Owned by City | _ | RS-3 | 20 NEW CITY | Partially Verified | _ | _ |
| | | | | | | | | |
| 20-08-125-043-0000 | 1510 W 51ST ST | Owned by City | - | B3-2 | 20 NEW CITY | Unverified | - | - |
| 20-08-407-041-0000 | 5148 S HALSTED ST | Owned by City | - | B3-2 | 20 NEW CITY | Unverified | - | - |
| 20-08-315-004-0000 | 5307 S BISHOP ST | Owned by City | - | RS-3 | 20 NEW CITY | Unverified | - | - |
| 20-08-407-019-0000 | 852 W 52ND ST | Owned by City | - | RS-3 | 20 NEW CITY | Unverified | - | - |
| 20-08-313-026-0000 | 5304 S LAFLIN ST | Owned by City | - | RS-3 | 20 NEW CITY | Unverified | - | _ |
| 20-08-311-003-0000 | 5205 S BISHOP ST | | _ | RS-3 | 20 NEW CITY | Unverified | = | _ |
| | 5303 S ABERDEEN ST | | - | | | Unverified | | - |
| 20-08-417-002-0000 | | Owned by city | | RS-3 | 20 NEW CITY | | - | - |
| 20-16-405-031-0000 | 37 W 59TH ST | Owned by City | - | C1-2 | 20 WASHINGTON PARK | Unverified | - | - |
| 20-08-216-010-0000 | 5025 S ABERDEEN ST | Owned by City | - | RS-3 | 20 NEW CITY | Unverified | - | - |
| 20-15-111-016-0000 | 5626 S CALUMET AVE | Owned by City | - | RM-5 | 20 WASHINGTON PARK | Unverified | - | - |
| 20-09-328-003-0000 | 747 W 54TH PL | | - | B3-2 | 20 NEW CITY | Partially Verified | = | - |
| 20-09-113-026-0000 | 5034 S UNION AVE | Owned by City | | RS-3 | 20 NEW CITY | Unverified | - | _ |
| 20-09-324-011-0000 | 739 W 54TH ST | Owned by City | _ | RS-3 | 20 NEW CITY | Unverified | = | _ |
| | | | | | | | | |
| 20-08-213-014-0000 | 825 W 49TH PL | Owned by City | - | RS-3 | 20 NEW CITY | Unverified | - | - |
| 20-09-309-014-0000 | 5233 S EMERALD AVE | | - | RS-3 | 20 NEW CITY | Partially Verified | - | - |
| 20-09-329-038-0000 | 618 W GARFIELD BLVD | Owned by City | - | RS-3 | 20 NEW CITY | Unverified | - | - |
| 20-22-204-019-0000 | 6349 S ST LAWRENCE AVE | Owned by City | - | RT-4 | 20 WOODLAWN | Partially Verified | - | - |
| 20-08-405-013-0000 | 829 W 51ST ST | Owned by City | - | RS-3 | 20 NEW CITY | Partially Verified | - | - |
| 20-08-122-032-0000 | 1342 W 50TH ST | | _ | RT-4 | 20 NEW CITY | Unverified | = | _ |
| 20-09-325-010-0000 | 620 W 54TH PL | Owned by City | | RS-3 | 20 NEW CITY | Unverified | | |
| | | | - | | | | - | - |
| 20-16-102-065-0000 | 5602 S LOWE AVE | Owned by City | - | RS-3 | 20 ENGLEWOOD | Unverified | - | - |
| 20-08-310-005-0000 | 5215 S LAFLIN ST | Owned by City | - | RS-3 | 20 NEW CITY | Partially Verified | - | - |
| 20-15-310-025-0000 | 6032 S CALUMET AVE | Owned by City | - | RM-5 | 20 WASHINGTON PARK | Unverified | - | - |
| 20-15-123-015-0000 | 5818 S CALUMET AVE | Owned by City | - | RM-5 | 20 WASHINGTON PARK | Partially Verified | - | - |
| 20-08-319-019-0000 | 5404 S LOOMIS BLVD | Owned by City | - | RT-4 | 20 NEW CITY | Partially Verified | - | - |
| 20-16-407-002-0000 | 355 W 60TH ST | Owned by City | - | RS-3 | 20 ENGLEWOOD | Partially Verified | - | - |
| 20-15-316-018-0000 | 6233 S PRAIRIE AVE | Owned by City | _ | RM-5 | 20 WASHINGTON PARK | Unverified | - | _ |
| | | | | | | | | |
| 20-15-105-016-0000 | 220 E 56TH ST | Owned by City | - | RM-5 | 20 WASHINGTON PARK | Partially Verified | - | - |
| 20-21-116-040-0000 | 6558 S UNION AVE | Owned by City | - | RT-4 | 20 ENGLEWOOD | Partially Verified | - | - |
| 20-08-219-019-0000 | 856 W 50TH PL | Owned by City | - | RS-3 | 20 NEW CITY | Unverified | - | - |
| | | | | | | | | |
| 20-08-314-016-0000 | 5339 S LAFLIN ST | Owned by City | - | RS-3 | 20 NEW CITY | Unverified | - | - |
| 20-08-314-016-0000 20-08-404-011-0000 | 5339 S LAFLIN ST 933 W 51ST ST | | - | RS-3 RT-4 | 20 NEW CITY 20 NEW CITY | Unverified Unverified | - | - |
| | | | - - | | | | • | - |
| 20-08-404-011-0000 | 933 W 51ST ST | Owned by City Owned by City | - | RT-4 | 20 NEW CITY | Unverified | - | - |
| 20-08-404-011-0000 20-08-315-022-0000 20-15-109-051-0000 | 933 W 51ST ST 5343 S BISHOP ST 5644 S INDIANA AVE | Owned by City Owned by City Owned by City | - - - | RT-4 RS-3 RM-5 | 20 NEW CITY 20 NEW CITY 20 WASHINGTON PARK | Unverified Unverified Unverified | | - |
| 20-08-404-011-0000 20-08-315-022-0000 20-15-109-051-0000 20-22-105-046-0000 | 933 W 51ST ST 5343 S BISHOP ST 5644 S INDIANA AVE 6638 S MICHIGAN AVE | Owned by City Owned by City Owned by City Owned by City | - - - | RT-4 RS-3 RM-5 RS-3 | 20 NEW CITY 20 NEW CITY 20 WASHINGTON PARK 20 GREATER GRAND CROSSING | Unverified Unverified Unverified Partially Verified | - | - |
| 20-08-404-011-0000 20-08-315-022-0000 20-15-109-051-0000 20-22-105-046-0000 20-09-316-013-0000 | 933 W 51ST ST 5343 S BISHOP ST 5644 S INDIANA AVE 6638 S MICHIGAN AVE 5333 S HALSTED ST | Owned by City Owned by City Owned by City Owned by City Owned by City | - - - - | RT-4 RS-3 RM-5 RS-3 C1-2 | 20 NEW CITY 20 NEW CITY 20 WASHINGTON PARK 20 GREATER GRAND CROSSING 20 NEW CITY | Unverified Unverified Unverified Partially Verified Unverified | - - - - - | - |
| 20-08-404-011-0000 20-08-315-022-0000 20-15-109-051-0000 20-22-105-046-0000 20-09-316-013-0000 20-16-209-014-0000 | 933 W 51ST ST 5343 S BISHOP ST 5644 S INDIANA AVE 6638 S MICHIGAN AVE 5333 S HALSTED ST 330 W 58TH ST | Owned by City Owned by City Owned by City Owned by City Owned by City Owned by City | - - - | RT-4 RS-3 RM-5 RS-3 C1-2 RS-3 | 20 NEW CITY 20 NEW CITY 20 WASHINGTON PARK 20 GREATER GRAND CROSSING 20 NEW CITY 20 ENGLEWOOD | Unverified Unverified Unverified Partially Verified Unverified Unverified | - - - - - - - | - |
| 20-08-404-011-0000 20-08-315-022-0000 20-15-109-051-0000 20-22-105-046-0000 20-09-316-013-0000 20-09-113-037-0000 | 933 W 51ST ST 5343 S BISHOP ST 5644 S INDIANA AVE 6638 S MICHIGAN AVE 5333 S HALSTED ST 330 W 58TH ST 722 W 51ST ST | Owned by City Owned by City Owned by City Owned by City Owned by City Owned by City Owned by City | - - - | RT-4 RS-3 RM-5 RS-3 C1-2 RS-3 RS-3 | 20 NEW CITY 20 NEW CITY 20 WASHINGTON PARK 20 GREATER GRAND CROSSING 20 NEW CITY 20 ENGLEWOOD 20 NEW CITY | Unverified Unverified Unverified Partially Verified Unverified Unverified Partially Verified | · · · · · · · · · · · · · · · · · · · | - |
| 20-08-404-011-0000 20-08-315-022-0000 20-15-109-051-0000 20-22-105-046-0000 20-09-316-013-0000 20-16-209-014-0000 | 933 W 51ST ST 5343 S BISHOP ST 5644 S INDIANA AVE 6638 S MICHIGAN AVE 5333 S HALSTED ST 330 W 58TH ST | Owned by City Owned by City Owned by City Owned by City Owned by City Owned by City | - - - | RT-4 RS-3 RM-5 RS-3 C1-2 RS-3 RS-3 RT-4 | 20 NEW CITY 20 NEW CITY 20 WASHINGTON PARK 20 GREATER GRAND CROSSING 20 NEW CITY 20 ENGLEWOOD 20 NEW CITY 20 ENGLEWOOD | Unverified Unverified Unverified Partially Verified Unverified Unverified | | - |
| 20-08-404-011-0000 20-08-315-022-0000 20-15-109-051-0000 20-22-105-046-0000 20-09-316-013-0000 20-09-113-037-0000 | 933 W 51ST ST 5343 S BISHOP ST 5644 S INDIANA AVE 6638 S MICHIGAN AVE 5333 S HALSTED ST 330 W 58TH ST 722 W 51ST ST | Owned by City Owned by City Owned by City Owned by City Owned by City Owned by City Owned by City | - - - | RT-4 RS-3 RM-5 RS-3 C1-2 RS-3 RS-3 | 20 NEW CITY 20 NEW CITY 20 WASHINGTON PARK 20 GREATER GRAND CROSSING 20 NEW CITY 20 ENGLEWOOD 20 NEW CITY | Unverified Unverified Unverified Partially Verified Unverified Unverified Partially Verified | | - |
| 20-08-404-011-0000 20-08-315-022-0000 20-15-109-051-0000 20-22-105-046-0000 20-09-316-013-0000 20-16-209-014-0000 20-09-113-037-0000 20-21-116-039-0000 | 933 W 51ST ST 5343 S BISHOP ST 5644 S INDIANA AVE 6638 S MICHIGAN AVE 5333 S HALSTED ST 330 W 58TH ST 722 W 51ST ST 6556 S UNION AVE | Owned by City Owned by City | - - - | RT-4 RS-3 RM-5 RS-3 C1-2 RS-3 RS-3 RT-4 | 20 NEW CITY 20 NEW CITY 20 WASHINGTON PARK 20 GREATER GRAND CROSSING 20 NEW CITY 20 ENGLEWOOD 20 NEW CITY 20 ENGLEWOOD | Unverified Unverified Unverified Partially Verified Unverified Unverified Partially Verified Partially Verified | | - |
| 20-08-404-011-0000 20-08-315-022-0000 20-15-109-051-0000 20-22-105-046-0000 20-09-316-013-0000 20-09-113-037-0000 20-21-116-039-0000 20-15-114-005-0000 | 933 W 51ST ST 5343 S BISHOP ST 5644 S INDIANA AVE 6638 S MICHIGAN AVE 5333 S HALSTED ST 330 W 58TH ST 722 W 51ST ST 6556 S UNION AVE 5724 S MICHIGAN AVE | Owned by City Owned by City | - - - | RT-4 RS-3 RM-5 RS-3 C1-2 RS-3 RS-3 RT-4 RM-5 | 20 NEW CITY 20 NEW CITY 20 WASHINGTON PARK 20 GREATER GRAND CROSSING 20 NEW CITY 20 ENGLEWOOD 20 NEW CITY 20 ENGLEWOOD 20 WASHINGTON PARK | Unverified Unverified Unverified Partially Verified Unverified Partially Verified Partially Verified Partially Verified Partially Verified | | - |
| 20-08-404-011-0000 20-08-315-022-0000 20-15-109-051-0000 20-22-105-046-0000 20-09-316-013-0000 20-19-13-037-0000 20-15-114-005-0000 20-15-114-005-0000 20-09-112-002-0000 20-09-112-002-0000 | 933 W 51ST ST 5343 S BISHOP ST 5644 S INDIANA AVE 6638 S MICHIGAN AVE 5333 S HALSTED ST 330 W 58TH ST 722 W 51ST ST 6556 S UNION AVE 5724 S MICHIGAN AVE 728 W 54TH PL 5003 S HALSTED ST | Owned by City Owned by City | - - - | RT-4 RS-3 RM-5 RS-3 C1-2 RS-3 RS-3 RT-4 RM-5 RS-3 B3-2 | 20 NEW CITY 20 NEW CITY 20 WASHINGTON PARK 20 GREATER GRAND CROSSING 20 NEW CITY 20 ENGLEWOOD 20 NEW CITY 20 ENGLEWOOD 20 WASHINGTON PARK 20 NEW CITY 20 ENGLEWOOD | Unverified Unverified Unverified Partially Verified Unverified Partially Verified Partially Verified Partially Verified Unverified Unverified | | - |
| 20-08-404-011-0000 20-08-315-022-0000 20-15-109-051-0000 20-22-105-046-0000 20-09-316-013-0000 20-09-113-037-0000 20-09-113-037-0000 20-113-116-039-0000 20-09-324-029-0000 20-09-112-002-0000 20-08-123-031-0000 | 933 W 51ST ST 5343 S BISHOP ST 5644 S INDIANA AVE 6638 S MICHIGAN AVE 5333 S HALSTED ST 330 W 58TH ST 722 W 51ST ST 6556 S UNION AVE 5724 S MICHIGAN AVE 728 W 54TH PL 5003 S HALSTED ST 1232 W 50TH ST | Owned by City Owned by City | - - - - - - - - - - - - | RT-4 RS-3 RM-5 RS-3 C1-2 RS-3 RS-3 RT-4 RM-5 RS-3 B3-2 RS-3 | 20 NEW CITY 20 NEW CITY 20 WASHINGTON PARK 20 GREATER GRAND CROSSING 20 NEW CITY 20 ENGLEWOOD 20 NEW CITY 20 ENGLEWOOD 20 WASHINGTON PARK 20 NEW CITY 20 NEW CITY 20 NEW CITY 20 NEW CITY | Unverified Unverified Partially Verified Unverified Unverified Unverified Partially Verified Partially Verified Unverified Unverified Unverified | | |
| 20-08-404-011-0000 20-08-315-022-0000 20-15-109-051-0000 20-22-105-046-0000 20-09-316-013-0000 20-09-113-037-0000 20-21-116-039-0000 20-113-037-0000 20-09-112-005-0000 20-09-112-005-0000 20-09-112-002-0000 20-09-113-031-0000 20-09-113-035-0000 | 933 W 51ST ST 5343 S BISHOP ST 5644 S INDIANA AVE 6638 S MICHIGAN AVE 5333 S HALSTED ST 330 W 58TH ST 722 W 51ST ST 6556 S UNION AVE 5724 S MICHIGAN AVE 728 W 54TH PL 5003 S HALSTED ST 1232 W 50TH ST 742 W 51ST ST | Owned by City | - - - | RT-4 RS-3 RM-5 RS-3 C1-2 RS-3 RS-3 RT-4 RM-5 RS-3 B3-2 RS-3 C1-2 | 20 NEW CITY 20 NEW CITY 20 WASHINGTON PARK 20 GREATER GRAND CROSSING 20 NEW CITY 20 ENGLEWOOD 20 NEW CITY 20 ENGLEWOOD 20 WASHINGTON PARK 20 NEW CITY | Unverified Unverified Unverified Partially Verified Unverified Unverified Partially Verified Partially Verified Partially Verified Unverified Unverified Unverified Unverified Partially Verified Partially Verified | | |
| 20-08-404-011-0000 20-08-315-022-0000 20-15-109-051-0000 20-22-105-046-0000 20-09-316-013-0000 20-09-113-037-0000 20-15-114-005-0000 20-15-114-005-0000 20-09-112-002-0000 20-09-112-002-0000 20-08-123-031-0000 20-09-112-002-0000 20-08-123-031-0000 20-08-123-031-0000 20-08-420-025-0000 | 933 W 51ST ST 5343 S BISHOP ST 5644 S INDIANA AVE 6638 S MICHIGAN AVE 5333 S HALSTED ST 330 W 58TH ST 722 W 51ST ST 6556 S UNION AVE 5724 S MICHIGAN AVE 728 W 54TH PL 5003 S HALSTED ST 1232 W 50TH ST 724 W 50TH ST 724 W 53TR DPL | Owned by City | - - - - - - - - - - - - | RT-4 RS-3 RM-5 RS-3 C1-2 RS-3 RS-3 RT-4 RM-5 RS-3 B3-2 RS-3 C1-2 RS-3 | 20 NEW CITY 20 NEW CITY 20 WASHINGTON PARK 20 GREATER GRAND CROSSING 20 NEW CITY 20 ENGLEWOOD 20 NEW CITY 20 ENGLEWOOD 20 WASHINGTON PARK 20 NEW CITY | Unverified Unverified Unverified Partially Verified Unverified Unverified Partially Verified Partially Verified Partially Verified Unverified Unverified Unverified Unverified Unverified Unverified Partially Verified Partially Verified | | |
| 20-08-404-011-0000 20-08-315-022-0000 20-15-109-051-0000 20-22-105-046-0000 20-09-316-013-0000 20-09-316-013-0000 20-09-113-037-0000 20-113-037-0000 20-09-324-029-0000 20-09-112-002-0000 20-09-113-032-0000 20-09-113-029-0000 20-09-113-029-0000 20-08-123-031-0000 20-09-105-0010-0000 | 933 W 51ST ST 5343 S BISHOP ST 5644 S INDIANA AVE 6638 S MICHIGAN AVE 5333 S HALSTED ST 330 W 58TH ST 722 W 51ST ST 6556 S UNION AVE 5724 S MICHIGAN AVE 728 W 54TH PL 5003 S HALSTED ST 1232 W 50TH ST 742 W 51ST ST 836 W 53RD PL 633 E 63RD ST | Owned by City | - - - - - - - - - - - - | RT-4 RS-3 RM-5 RS-3 C1-2 RS-3 RT-4 RM-5 RS-3 RS-3 RS-3 RS-3 RS-3 RS-3 RS-3 RS-3 | 20 NEW CITY 20 NEW CITY 20 WASHINGTON PARK 20 GREATER GRAND CROSSING 20 NEW CITY 20 ENGLEWOOD 20 NEW CITY 20 ENGLEWOOD 20 WASHINGTON PARK 20 NEW CITY | Unverified Unverified Unverified Unverified Unverified Unverified Unverified Partially Verified Partially Verified Partially Verified Unverified Unverified Unverified Unverified Unverified Partially Verified Partially Verified Partially Verified | | |
| 20-08-404-011-0000 20-08-315-022-0000 20-15-109-051-0000 20-22-105-046-0000 20-09-316-013-0000 20-09-113-037-0000 20-21-116-039-0000 20-09-112-005-0000 20-09-112-002-0000 20-09-112-002-0000 20-09-113-037-0000 20-08-123-031-0000 20-08-123-0000 20-08-123-10000 20-08-123-10000 20-08-123-10000 20-08-123-10000 | 933 W 51ST ST 5343 S BISHOP ST 5644 S INDIANA AVE 6638 S MICHIGAN AVE 5333 S HALSTED ST 330 W 58TH ST 722 W 51ST ST 6556 S UNION AVE 5724 S MICHIGAN AVE 728 W 54TH PL 5003 S HALSTED ST 1232 W 50TH ST 742 W 51ST ST 636 G SABO PL 633 E 63RD ST 5726 S WABASH AVE | Owned by City | - - - - - - - - - - - - | RT-4 RS-3 RM-5 RS-3 C1-2 RS-3 RS-3 RT-4 RM-5 RS-3 RS-3 RS-3 RS-3 RS-3 RS-3 RS-3 RT-4 | 20 NEW CITY 20 NEW CITY 20 WASHINGTON PARK 20 GREATER GRAND CROSSING 20 NEW CITY 20 ENGLEWOOD 20 NEW CITY 20 ENGLEWOOD 20 WASHINGTON PARK 20 NEW CITY 20 WOODLAWN 20 WASHINGTON PARK | Unverified Unverified Unverified Partially Verified Unverified Partially Verified Partially Verified Partially Verified Unverified Unverified Unverified Partially Verified Partially Verified Partially Verified Unverified Unverified Unverified Unverified Unverified Unverified Unverified | | |
| 20-08-404-011-0000 20-08-315-022-0000 20-15-109-051-0000 20-22-105-046-0000 20-09-316-013-0000 20-09-316-013-0000 20-09-113-037-0000 20-113-037-0000 20-09-324-029-0000 20-09-112-002-0000 20-09-113-032-0000 20-09-113-029-0000 20-09-113-029-0000 20-08-123-031-0000 20-09-105-0010-0000 | 933 W 51ST ST 5343 S BISHOP ST 5644 S INDIANA AVE 6638 S MICHIGAN AVE 5333 S HALSTED ST 330 W 58TH ST 722 W 51ST ST 6556 S UNION AVE 5724 S MICHIGAN AVE 728 W 54TH PL 5003 S HALSTED ST 1232 W 50TH ST 742 W 51ST ST 836 W 53RD PL 633 E 63RD ST | Owned by City | - - - - - - - - - - - - | RT-4 RS-3 RM-5 RS-3 C1-2 RS-3 RT-4 RM-5 RS-3 RS-3 RS-3 RS-3 RS-3 RS-3 RS-3 RS-3 | 20 NEW CITY 20 NEW CITY 20 WASHINGTON PARK 20 GREATER GRAND CROSSING 20 NEW CITY 20 ENGLEWOOD 20 NEW CITY 20 ENGLEWOOD 20 WASHINGTON PARK 20 NEW CITY | Unverified Unverified Unverified Unverified Unverified Unverified Unverified Partially Verified Partially Verified Partially Verified Unverified Unverified Unverified Unverified Unverified Partially Verified Partially Verified Partially Verified | | |
| 20-08-404-011-0000 20-08-315-022-0000 20-15-109-051-0000 20-22-105-046-0000 20-09-316-013-0000 20-09-113-037-0000 20-21-116-039-0000 20-09-112-005-0000 20-09-112-002-0000 20-09-112-002-0000 20-09-113-037-0000 20-08-123-031-0000 20-08-123-0000 20-08-123-10000 20-08-123-10000 20-08-123-10000 20-08-123-10000 | 933 W 51ST ST 5343 S BISHOP ST 5644 S INDIANA AVE 6638 S MICHIGAN AVE 5333 S HALSTED ST 330 W 58TH ST 722 W 51ST ST 6556 S UNION AVE 5724 S MICHIGAN AVE 728 W 54TH PL 5003 S HALSTED ST 1232 W 50TH ST 742 W 51ST ST 636 G SABO PL 633 E 63RD ST 5726 S WABASH AVE | Owned by City | | RT-4 RS-3 RM-5 RS-3 C1-2 RS-3 RS-3 RT-4 RM-5 RS-3 RS-3 RS-3 RS-3 RS-3 RS-3 RS-3 RT-4 | 20 NEW CITY 20 NEW CITY 20 WASHINGTON PARK 20 GREATER GRAND CROSSING 20 NEW CITY 20 ENGLEWOOD 20 NEW CITY 20 ENGLEWOOD 20 WASHINGTON PARK 20 NEW CITY 20 WOODLAWN 20 WASHINGTON PARK | Unverified Unverified Unverified Partially Verified Unverified Partially Verified Partially Verified Partially Verified Unverified Unverified Unverified Partially Verified Partially Verified Partially Verified Unverified Unverified Unverified Unverified Unverified Unverified Unverified | | |
| 20-08-404-011-0000 20-08-315-022-0000 20-13-109-051-0000 20-02-105-046-0000 20-09-316-013-0000 20-09-113-037-0000 20-21-116-039-0000 20-15-114-005-0000 20-09-112-002-0000 20-09-112-002-0000 20-08-123-031-0000 20-08-123-031-0000 20-08-420-025-0000 20-08-420-025-0000 20-08-422-039-0000 20-08-422-039-0000 | 933 W 51ST ST 5343 S BISHOP ST 5644 S INDIANA AVE 6638 S MICHIGAN AVE 5333 S HALSTED ST 330 W S8TH ST 722 W 51ST ST 6556 S UNION AVE 5724 S MICHIGAN AVE 728 W 54TH PL 5003 S HALSTED ST 1232 W 50TH ST 742 W 51ST ST 836 W 53RD PL 633 E 63RD ST 5726 S WABASH AVE 5342 S HALSTED ST | Owned by City | | RT-4 RS-3 RM-5 RS-3 C1-2 RS-3 RS-3 RT-4 RM-5 RS-3 B3-2 C1-2 RS-3 B3-3 C1-2 RS-3 B3-3 C1-2 RS-3 B3-3 C1-2 RS-3 B3-3 C1-2 RS-3 C1-2 RS-3 C1-2 RS-3 C1-2 RS-3 C1-2 RS-3 RS-3 RT-4 C1-2 | 20 NEW CITY 20 NEW CITY 20 WASHINGTON PARK 20 GREATER GRAND CROSSING 20 NEW CITY 20 ENGLEWOOD 20 NEW CITY 20 ENGLEWOOD 20 WASHINGTON PARK 20 NEW CITY 20 WASHINGTON PARK 20 NEW CITY | Unverified Unverified Unverified Partially Verified Partially Verified Partially Verified Partially Verified Partially Verified Unverified Unverified Unverified Unverified Partially Verified Partially Verified Partially Verified Partially Verified Unverified Unverified Unverified Unverified Unverified Unverified | | |
| 20-08-404-011-0000 20-08-315-022-0000 20-15-109-051-0000 20-22-105-046-0000 20-09-316-013-0000 20-09-313-013-0000 20-113-037-0000 20-113-037-0000 20-09-314-005-0000 20-09-314-005-0000 20-09-112-002-0000 20-09-113-029-0000 20-08-123-031-0000 20-08-123-0000 20-08-123-0000 20-08-133-0000 20-08-133-0000 20-08-313-0000 20-08-313-0000 20-08-313-0000 20-08-313-0000 20-08-313-0000 20-08-313-0000 | 933 W 51ST ST 5343 S BISHOP ST 5644 S INDIANA AVE 6638 S MICHIGAN AVE 6638 S MICHIGAN AVE 5333 S HALSTED ST 330 W 58TH ST 722 W 51ST ST 6556 S UNION AVE 5724 S MICHIGAN AVE 728 W 54TH PL 5003 S HALSTED ST 1232 W 50TH ST 742 W 51ST ST 836 W 53RD PL 633 E 63RD ST 5726 S WABASH AVE 5342 S HALSTED ST 5726 S WABASH AVE 5342 S HALSTED ST 5124 S LOOMIS BLVD 5709 S MICHIGAN AVE | Owned by City | | RT-4 RS-3 RM-5 RS-3 C1-2 RS-3 RT-4 RM-5 | 20 NEW CITY 20 NEW CITY 20 WASHINGTON PARK 20 GREATER GRAND CROSSING 20 NEW CITY 20 ENGLEWOOD 20 NEW CITY 20 ENGLEWOOD 20 WASHINGTON PARK 20 NEW CITY 20 WOODLAWN 20 WASHINGTON PARK 20 NEW CITY 20 WOODLAWN 20 WASHINGTON PARK 20 NEW CITY 20 NEW CITY | Unverified Unverified Unverified Partially Verified Partially Verified Partially Verified Partially Verified Partially Verified Unverified Unverified Unverified Partially Verified Partially Verified Partially Verified Unverified | | |
| 20-08-404-011-0000 20-08-315-022-0000 20-12-109-051-0000 20-22-105-046-0000 20-09-316-013-0000 20-09-316-013-0000 20-09-113-037-0000 20-15-114-005-0000 20-09-324-029-0000 20-09-112-002-0000 20-09-112-002-0000 20-09-113-029-0000 20-08-420-90000 20-08-420-90000 20-08-420-90000 20-08-420-90000 20-08-420-90000 20-08-420-90000 20-15-113-027-00000 20-08-303-031-00000 20-15-115-002-00000 20-15-115-002-00000 20-15-115-002-00000 | 933 W 51ST ST 5343 S BISHOP ST 5644 S INDIANA AVE 6638 S MICHIGAN AVE 6638 S MICHIGAN AVE 5333 S HALSTED ST 330 W 58TH ST 722 W 51ST ST 6556 S UNION AVE 5724 S MICHIGAN AVE 728 W 54TH PL 5003 S HALSTED ST 1232 W 50TH ST 742 W 51ST ST 836 W 53RD PL 633 E 63RD ST 5726 S WABASH AVE 5342 S HALSTED ST 5124 S LOOMIS BLVD 5709 S MICHIGAN AVE 5544 S HALSTED ST | Owned by City | | RT-4 RS-3 RM-5 RS-3 C1-2 RS-3 RS-3 RT-4 RM-5 RS-3 B3-2 RS-3 B3-2 RS-3 B3-2 RS-3 B3-3 C1-2 RS-3 B3-3 B3-3 B3-3 B3-3 B3-3 B3-3 B3-3 | 20 NEW CITY 20 NEW CITY 20 WASHINGTON PARK 20 GREATER GRAND CROSSING 20 NEW CITY 20 ENGLEWOOD 20 NEW CITY 20 ENGLEWOOD 20 WASHINGTON PARK 20 NEW CITY 20 WOODLAWN 20 WASHINGTON PARK 20 NEW CITY 20 NEW CITY 20 NEW CITY 20 NEW CITY 20 WOODLAWN 20 WASHINGTON PARK 20 NEW CITY 20 WASHINGTON PARK 20 ENGLEWOOD | Unverified Unverified Unverified Unverified Unverified Unverified Unverified Partially Verified Partially Verified Partially Verified Unverified Partially Verified Partially Verified | | |
| 20-08-404-011-0000 20-08-315-022-0000 20-15-109-051-0000 20-22-105-046-0000 20-09-316-013-0000 20-09-316-013-0000 20-09-113-037-0000 20-113-037-0000 20-09-114-005-0000 20-09-324-029-0000 20-09-112-002-0000 20-09-113-029-0000 20-08-123-031-0000 20-15-113-029-0000 20-15-113-027-0000 20-15-113-027-0000 20-15-115-002-0000 20-15-115-002-0000 20-15-115-002-0000 20-15-115-002-0000 20-15-115-002-0000 20-15-115-002-0000 20-15-115-002-0000 20-15-115-002-0000 20-15-115-002-0000 20-15-22-00000 20-15-22-00000 20-15-22-000000 20-15-22-000000 20-15-210-000000000000000000000000000000 | 933 W 51ST ST 5343 S BISHOP ST 5644 S INDIANA AVE 6638 S MICHIGAN AVE 6638 S MICHIGAN AVE 5333 S HALSTED ST 320 W 58TH ST 722 W 51ST ST 6556 S UNION AVE 5724 S MICHIGAN AVE 728 W 54TH PL 5003 S HALSTED ST 1232 W 50TH ST 742 W 51ST ST 836 W 53RD PL 633 E 63RD ST 5726 S WABASH AVE 5342 S HALSTED ST 5124 S LOOMIS BLVD 5709 S MICHIGAN AVE 5709 S MICHIGAN AVE 5445 S HALSTED ST 5716 S WABASH AVE 5709 S MICHIGAN AVE 5709 S MICHIGAN AVE 5741 S EVANS AVE | Owned by City | | RT-4 RS-3 RM-5 RS-3 C1-2 RS-3 RT-4 RM-5 RS-3 RT-4 RM-5 RS-3 B3-2 RS-3 B3-2 RS-3 RT-4 C1-2 RT-4 RM-5 RS-3 RT-4 C1-2 RT-4 RM-5 RS-3 RT-4 RM-5 RS-3 RT-4 RM-5 RS-3 RT-4 RM-5 RS-3 RS-3 RT-4 RM-5 RS-3 RS-3 RS-3 RS-3 RS-3 RS-3 | 20 NEW CITY 20 NEW CITY 20 WASHINGTON PARK 20 GREATER GRAND CROSSING 20 NEW CITY 20 ENGLEWOOD 20 NEW CITY 20 ENGLEWOOD 20 NEW CITY 20 ENGLEWOOD 20 WASHINGTON PARK 20 NEW CITY 20 WOODLAWN 20 WASHINGTON PARK 20 NEW CITY | Unverified Unverified Unverified Unverified Unverified Unverified Unverified Partially Verified Partially Verified Partially Verified Partially Verified Unverified Unverified Unverified Partially Verified Partially Verified Unverified Partially Verified Partially Verified | | |
| 20-08-404-011-0000 20-08-315-022-0000 20-15-109-051-0000 20-22-105-046-0000 20-09-316-013-0000 20-09-316-013-0000 20-113-037-0000 20-113-037-0000 20-09-314-005-0000 20-09-314-005-0000 20-09-314-005-0000 20-09-112-002-0000 20-08-123-003-0000 20-08-123-0000 20-08-123-0000 20-08-123-0000 20-08-13-0000 20-15-113-027-0000 20-08-422-039-0000 20-08-422-039-0000 20-15-115-002-0000 20-15-115-002-0000 20-17-207-021-0000 20-12-206-005-0000 20-12-406-005-0000 20-08-402-020-0000 | 933 W 51ST ST 5343 S BISHOP ST 5644 S INDIANA AVE 6638 S MICHIGAN AVE 6638 S MICHIGAN AVE 5333 S HALSTED ST 330 W 58TH ST 722 W 51ST ST 6556 S UNION AVE 5724 S MICHIGAN AVE 728 W 54TH PL 5003 S HALSTED ST 1232 W 50TH ST 742 W 51ST ST 836 W 53RD PL 633 E 63RD ST 5726 S WABASH AVE 5342 S HALSTED ST 5726 S WABASH AVE 5342 S HALSTED ST 5726 S WABASH AVE 5343 K SHALSTED ST 57124 S LOOMIS BLVD 5709 S MICHIGAN AVE 5544 S HALSTED ST 6711 S EVANS AVE 5133 S ABERDEEN ST | Owned by City | | RT-4 RS-3 RS-3 RS-3 RS-3 RS-3 RS-3 RS-3 RS-3 | 20 NEW CITY 20 NEW CITY 20 WASHINGTON PARK 20 GREATER GRAND CROSSING 20 NEW CITY 20 ENGLEWOOD 20 NEW CITY 20 ENGLEWOOD 20 WASHINGTON PARK 20 NEW CITY 20 WOODLAWN 20 WASHINGTON PARK 20 NEW CITY 20 NEW CITY 20 WOODLAWN 20 TO NEW CITY 20 NEW CITY | Unverified Unverified Unverified Partially Verified Partially Verified Partially Verified Partially Verified Partially Verified Partially Verified Unverified Unverified Unverified Partially Verified Partially Verified Unverified Unverified Unverified Unverified Unverified Unverified Unverified Partially Verified Partially Verified Partially Verified Partially Verified | | |
| 20-08-404-011-0000 20-08-315-022-0000 20-12-109-051-0000 20-22-105-046-0000 20-09-316-013-0000 20-09-316-013-0000 20-09-113-037-0000 20-09-113-037-0000 20-09-112-002-0000 20-09-112-002-0000 20-08-123-031-0000 20-09-112-002-0000 20-08-20-0000 20-15-113-027-0000 20-15-113-027-0000 20-15-113-027-0000 20-15-113-027-0000 20-15-113-027-0000 20-15-115-0000 20-15-115-0000 20-15-115-0000 20-15-115-0000 20-17-270-021-0000 20-18-40-005-0000 20-08-402-020-0000 20-08-402-020-0000 | 933 W 51ST ST 5343 S BISHOP ST 5644 S INDIANA AVE 6638 S MICHIGAN AVE 6638 S MICHIGAN AVE 5330 W 58TH ST 722 W 51ST ST 722 W 51ST ST 6556 S UNION AVE 5724 S MICHIGAN AVE 728 W 54TH PL 5003 S HALSTED ST 1232 W 50TH ST 742 W 51ST ST 1232 W 50TH ST 742 W 51ST ST 836 W 53RD PL 633 E 63RD ST 5726 S WABASH AVE 5342 S HALSTED ST 5124 S LOOMIS BLVD 5709 S MICHIGAN AVE 5544 S HALSTED ST 6711 S EVANS AVE 5133 S ABERDEEN ST 817 W 54TH PL | Owned by City | | RT-4 RS-3 RM-5 RS-3 RS-3 RT-4 RM-5 RS-3 RT-4 RM-5 RS-3 RS-3 C1-2 RS-3 B3-2 RS-3 B3-3 RT-4 RM-5 RS-3 B3-3 RT-4 RS-3 RS-3 RT-4 RS-3 RS-3 RS-3 RS-3 RS-3 RS-3 RS-3 | 20 NEW CITY 20 NEW CITY 20 WASHINGTON PARK 20 GREATER GRAND CROSSING 20 NEW CITY 20 ENGLEWOOD 20 NEW CITY 20 ENGLEWOOD 20 WASHINGTON PARK 20 NEW CITY 20 WOODLAWN 20 WASHINGTON PARK 20 NEW CITY 20 WOODLAWN 20 WASHINGTON PARK 20 ENGLEWOOD 20 WOODLAWN 20 NEW CITY 20 NEW CITY 20 NEW CITY | Unverified Unverified Unverified Unverified Unverified Unverified Unverified Partially Verified Partially Verified Partially Verified Unverified | | |
| 20-08-404-011-0000 20-08-315-022-0000 20-15-109-051-0000 20-22-105-046-0000 20-09-316-013-0000 20-09-316-013-0000 20-113-037-0000 20-113-037-0000 20-09-314-005-0000 20-09-314-005-0000 20-09-314-005-0000 20-09-112-002-0000 20-08-123-003-0000 20-08-123-0000 20-08-123-0000 20-08-123-0000 20-08-13-0000 20-15-113-027-0000 20-08-422-039-0000 20-08-422-039-0000 20-15-115-002-0000 20-15-115-002-0000 20-17-207-021-0000 20-12-206-005-0000 20-12-406-005-0000 20-08-402-020-0000 | 933 W 51ST ST 5343 S BISHOP ST 5644 S INDIANA AVE 6638 S MICHIGAN AVE 6638 S MICHIGAN AVE 5333 S HALSTED ST 330 W 58TH ST 722 W 51ST ST 6556 S UNION AVE 5724 S MICHIGAN AVE 728 W 54TH PL 5003 S HALSTED ST 1232 W 50TH ST 742 W 51ST ST 836 W 53RD PL 633 E 63RD ST 5726 S WABASH AVE 5342 S HALSTED ST 5726 S WABASH AVE 5342 S HALSTED ST 5726 S WABASH AVE 5343 K SHALSTED ST 57124 S LOOMIS BLVD 5709 S MICHIGAN AVE 5544 S HALSTED ST 6711 S EVANS AVE 5133 S ABERDEEN ST | Owned by City | | RT-4 RS-3 RS-3 RS-3 RS-3 RS-3 RS-3 RS-3 RS-3 | 20 NEW CITY 20 NEW CITY 20 WASHINGTON PARK 20 GREATER GRAND CROSSING 20 NEW CITY 20 ENGLEWOOD 20 NEW CITY 20 ENGLEWOOD 20 WASHINGTON PARK 20 NEW CITY 20 WOODLAWN 20 WASHINGTON PARK 20 NEW CITY 20 NEW CITY 20 WOODLAWN 20 TO NEW CITY 20 NEW CITY | Unverified Unverified Unverified Partially Verified Partially Verified Partially Verified Partially Verified Partially Verified Partially Verified Unverified Unverified Unverified Partially Verified Partially Verified Unverified Unverified Unverified Unverified Unverified Unverified Unverified Partially Verified Partially Verified Partially Verified Partially Verified | | |
| 20-08-404-011-0000 20-08-315-022-0000 20-12-109-051-0000 20-22-105-046-0000 20-09-316-013-0000 20-09-316-013-0000 20-09-113-037-0000 20-09-113-037-0000 20-09-112-002-0000 20-09-112-002-0000 20-08-123-031-0000 20-09-112-002-0000 20-08-20-0000 20-15-113-027-0000 20-15-113-027-0000 20-15-113-027-0000 20-15-113-027-0000 20-15-113-027-0000 20-15-115-0000 20-15-115-0000 20-15-115-0000 20-15-115-0000 20-17-270-021-0000 20-18-40-005-0000 20-08-402-020-0000 20-08-402-020-0000 | 933 W 51ST ST 5343 S BISHOP ST 5644 S INDIANA AVE 6638 S MICHIGAN AVE 6638 S MICHIGAN AVE 5330 W 58TH ST 722 W 51ST ST 722 W 51ST ST 6556 S UNION AVE 5724 S MICHIGAN AVE 728 W 54TH PL 5003 S HALSTED ST 1232 W 50TH ST 742 W 51ST ST 1232 W 50TH ST 742 W 51ST ST 836 W 53RD PL 633 E 63RD ST 5726 S WABASH AVE 5342 S HALSTED ST 5124 S LOOMIS BLVD 5709 S MICHIGAN AVE 5544 S HALSTED ST 6711 S EVANS AVE 5133 S ABERDEEN ST 817 W 54TH PL | Owned by City | | RT-4 RS-3 RM-5 RS-3 RS-3 RT-4 RM-5 RS-3 RT-4 RM-5 RS-3 RS-3 C1-2 RS-3 B3-2 RS-3 B3-3 RT-4 RM-5 RS-3 B3-3 RT-4 RS-3 RS-3 RT-4 RS-3 RS-3 RS-3 RS-3 RS-3 RS-3 RS-3 | 20 NEW CITY 20 NEW CITY 20 WASHINGTON PARK 20 GREATER GRAND CROSSING 20 NEW CITY 20 ENGLEWOOD 20 NEW CITY 20 ENGLEWOOD 20 WASHINGTON PARK 20 NEW CITY 20 WOODLAWN 20 WASHINGTON PARK 20 NEW CITY 20 WOODLAWN 20 WASHINGTON PARK 20 ENGLEWOOD 20 WOODLAWN 20 NEW CITY 20 NEW CITY 20 NEW CITY | Unverified Unverified Unverified Unverified Unverified Unverified Unverified Partially Verified Partially Verified Partially Verified Unverified | | |
| 20-08-404-011-0000 20-08-315-022-0000 20-15-109-051-0000 20-22-105-046-0000 20-09-316-013-0000 20-09-316-013-0000 20-09-113-037-0000 20-09-113-037-0000 20-09-112-002-0000 20-09-113-029-0000 20-09-113-029-0000 20-08-123-031-0000 20-15-113-027-0000 20-15-113-027-0000 20-15-113-027-0000 20-15-115-002-0000 20-15-115-002-0000 20-15-115-002-0000 20-15-115-002-0000 20-18-003-0000 20-18-003-0000 20-18-003-0000 20-18-003-0000 20-08-402-020-0000 20-08-402-020-0000 20-08-402-020-0000 20-08-430-031-0000 20-15-310-002-0000 | 933 W 51ST ST 5343 S BISHOP ST 5644 S INDIANA AVE 6638 S MICHIGAN AVE 6638 S MICHIGAN AVE 5333 S HALSTED ST 722 W 51ST ST 6556 S UNION AVE 5724 S MICHIGAN AVE 728 W 54TH PL 5003 S HALSTED ST 1232 W 50TH ST 742 W 51ST ST 836 W 53RD PL 633 E 63RD ST 5726 S WABASH AVE 5342 S HALSTED ST 5726 S WABASH AVE 5342 S HALSTED ST 57124 S LOOMIS BLVD 5709 S MICHIGAN AVE 5544 S HALSTED ST 6711 S EVANIS AVE 5543 S ABERDEEN ST 817 W 54TH PL 5911 S WABASH AVE 5911 S WABASH AVE | Owned by City | | RT-4 RS-3 RS-3 C1-2 RS-3 RS-3 RS-3 RS-3 RS-3 RS-3 RS-3 RS-3 | 20 NEW CITY 20 NEW CITY 20 WASHINGTON PARK 20 GREATER GRAND CROSSING 20 NEW CITY 20 ENGLEWOOD 20 NEW CITY 20 ENGLEWOOD 20 WASHINGTON PARK 20 NEW CITY 20 WOODLAWN 20 WASHINGTON PARK 20 NEW CITY 20 WOODLAWN 20 WASHINGTON PARK 20 ENGLEWOOD 20 WOODLAWN 20 NEW CITY 20 NEW CITY 20 WASHINGTON PARK 20 ENGLEWOOD 20 NEW CITY 20 WASHINGTON PARK 20 ENGLEWOOD | Unverified Unverified Unverified Partially Verified Partially Verified Partially Verified Partially Verified Partially Verified Partially Verified Unverified Unverified Unverified Partially Verified Partially Verified Partially Verified Unverified Partially Verified Partially Verified Partially Verified Partially Verified Partially Verified Partially Verified | | |
| 20-08-404-011-0000 20-08-315-022-0000 20-19-19-051-0000 20-22-105-046-0000 20-09-316-013-0000 20-09-316-013-0000 20-09-113-037-0000 20-09-113-037-0000 20-09-112-002-0000 20-09-112-002-0000 20-09-112-002-0000 20-09-113-029-0000 20-09-113-029-0000 20-19-09-109-0000 20-19-0000 20-19-0000 20-19-0000 20-19-0000 20-19-00000 20-19-0000 20-19-0000 20-19-0000 20-19-0000 20-19-0000 20-19-0000 20-19-0000 20-19-0000 20-19-10000 20-19-10000 20-19-10000 20-19-10000 20-19-10000 20-19-10000 20-19-10000 20-19-10000 20-19-10000 20-19-10000 20-19-10000 20-19-10000 20-19-10000 20-19-100000 20-19-100000 20-19-100000 20-19-100000 20-19-100000 | 933 W 51ST ST 5343 S BISHOP ST 5644 S INDIANA AVE 6638 S MICHIGAN AVE 5333 S HALSTED ST 330 W 58TH ST 722 W 51ST ST 6556 S UNION AVE 5724 S MICHIGAN AVE 728 W 54TH PL 5003 S HALSTED ST 1232 W 50TH ST 742 W 51ST ST 633 E 63RD ST 5726 S WABASH AVE 5342 S HALSTED ST 5124 S LOOMIS BLVD 5709 S MICHIGAN AVE 5709 S MICHIGAN AVE 5714 S WABASH AVE 5715 S WABASH AVE 5715 S WABASH AVE 5716 S WABASH AVE 5716 S WABASH AVE 5717 S MICHIGAN AVE 5718 S WABASH AVE | Owned by City | | RT-4 RS-3 RS-3 RS-3 RT-4 RM-5 RS-3 RT-4 RM-5 RS-3 RS-3 C1-2 RS-3 B3-2 RS-3 RT-4 C1-2 RT-4 RM-5 RS-3 RS-3 RT-4 RM-5 RS-3 RS-3 RT-4 RM-5 RS-3 RS-3 RS-3 RS-3 RS-3 RS-3 RS-3 RS-3 | 20 NEW CITY 20 NEW CITY 20 WASHINGTON PARK 20 GREATER GRAND CROSSING 20 NEW CITY 20 ENGLEWOOD 20 NEW CITY 20 ENGLEWOOD 20 WASHINGTON PARK 20 NEW CITY 20 WOODLAWN 20 WASHINGTON PARK 20 NEW CITY 20 WOODLAWN 20 NEW CITY | Unverified Unverified Unverified Unverified Unverified Unverified Partially Verified Partially Verified Partially Verified Unverified Partially Verified Partially Verified Unverified | | |
| 20-08-404-011-0000 20-08-315-022-0000 20-15-109-051-0000 20-22-105-046-0000 20-09-316-013-0000 20-09-316-013-0000 20-09-113-037-0000 20-09-113-037-0000 20-09-113-002-0000 20-09-113-029-0000 20-09-113-029-0000 20-08-123-031-0000 20-08-123-031-0000 20-15-113-027-0000 20-15-113-027-0000 20-15-115-022-0000 20-08-402-025-0000 20-15-109-0000 20-15-109-0000 20-15-109-0000 20-16-219-00000 20-16-219-00000 20-16-219-00000 20-16-219-00000 20-16-218-030-0000 20-16-218-030-0000 | 933 W 51ST ST 5343 S BISHOP ST 5644 S INDIANA AVE 6638 S MICHIGAN AVE 6638 S MICHIGAN AVE 5333 S HALSTED ST 722 W 51ST ST 722 W 51ST ST 722 W 51ST ST 6556 S UNION AVE 5724 S MICHIGAN AVE 728 W 54TH PL 5003 S HALSTED ST 1232 W 50TH ST 742 W 51ST ST 836 W 53RD PL 633 E 63RD ST 5726 S WABASH AVE 5342 S HALSTED ST 5124 S LOOMIS BLVD 5709 S MICHIGAN AVE 5343 S ABERDEEN ST 6711 S EVANS AVE 5153 S ABERDEEN ST 817 W 54TH PL 5829 S LA SALLE ST 5424 S HALSTED ST 5791 S WABASH AVE 5829 S LA SALLE ST 5444 S HALSTED ST 5714 S LABLE ST 5445 S LABLE ST 5446 S LA SALLE ST | Owned by City | | RT-4 RS-3 RS-3 RS-3 RS-3 RS-3 RS-3 RS-3 RS-3 | 20 NEW CITY 20 NEW CITY 20 WASHINGTON PARK 20 GREATER GRAND CROSSING 20 NEW CITY 20 ENGLEWOOD 20 NEW CITY 20 ENGLEWOOD 20 WASHINGTON PARK 20 NEW CITY 20 WOODLAWN 20 WASHINGTON PARK 20 NEW CITY | Unverified Unverified Unverified Unverified Unverified Unverified Unverified Partially Verified Partially Verified Partially Verified Unverified Unverified Unverified Unverified Partially Verified Partially Verified Partially Verified Unverified Unverified Unverified Unverified Unverified Unverified Unverified Partially Verified Partially Verified Partially Verified Unverified Partially Verified Unverified Partially Verified Unverified Unverified Unverified Partially Verified Partially Verified Partially Verified | | |
| 20-08-404-011-0000 20-08-315-022-0000 20-15-109-051-0000 20-22-105-046-0000 20-09-316-013-0000 20-09-316-013-0000 20-113-037-0000 20-113-037-0000 20-113-037-0000 20-09-314-005-0000 20-09-314-005-0000 20-09-314-029-0000 20-09-113-029-0000 20-08-123-031-0000 20-08-133-031-0000 20-15-113-027-0000 20-08-422-039-0000 20-15-115-002-0000 20-15-115-002-0000 20-15-115-002-0000 20-15-115-002-0000 20-15-115-002-0000 20-15-115-002-0000 20-15-115-002-0000 20-15-115-002-0000 20-15-115-002-0000 20-15-115-002-0000 20-15-115-002-0000 20-15-115-002-0000 20-16-219-025-0000 20-16-219-025-0000 20-16-218-030-0000 20-16-218-030-0000 20-16-218-030-0000 | 933 W 51ST ST 5343 S BISHOP ST 5644 S INDIANA AVE 6638 S MICHIGAN AVE 6638 S MICHIGAN AVE 5333 S HALSTED ST 722 W 51ST ST 6556 S UNION AVE 5724 S MICHIGAN AVE 728 W 54TH PL 5003 S HALSTED ST 1232 W 50TH ST 742 W 51ST ST 836 W 53RD PL 633 E 63RD ST 5726 S WABASH AVE 5342 S HALSTED ST 5726 S WABASH AVE 5342 S HALSTED ST 57124 S LOOMIS BLVD 5709 S MICHIGAN AVE 5544 S HALSTED ST 6711 S EVANS AVE 5153 S ABERDEEN ST 817 W 54TH PL 5911 S WABASH AVE 5829 S LA SALLE ST 5424 S HALSTED ST 5742 S LA SALLE ST 5740 S LA SALLE ST | Owned by City | | RT-4 RS-3 RS-3 RS-3 RS-3 RS-3 RS-3 RS-3 RS-3 | 20 NEW CITY 20 NEW CITY 20 WASHINGTON PARK 20 GREATER GRAND CROSSING 20 NEW CITY 20 ENGLEWOOD 20 NEW CITY 20 ENGLEWOOD 20 WASHINGTON PARK 20 NEW CITY 20 WOODLAWN 20 WASHINGTON PARK 20 NEW CITY 20 WOODLAWN 20 WASHINGTON PARK 20 ENGLEWOOD 20 WOODLAWN 20 NEW CITY 20 WASHINGTON PARK 20 ENGLEWOOD 20 NEW CITY 20 WASHINGTON PARK 20 ENGLEWOOD 20 NEW CITY 20 WASHINGTON PARK 20 ENGLEWOOD 20 NEW CITY 20 NEW CITY 20 WASHINGTON PARK 20 ENGLEWOOD 20 NEW CITY | Unverified Unverified Unverified Partially Verified Partially Verified Partially Verified Partially Verified Partially Verified Partially Verified Unverified Unverified Unverified Partially Verified Partially Verified Partially Verified Unverified Unverified Unverified Unverified Unverified Unverified Unverified Unverified Partially Verified Partially Verified Partially Verified Unverified Unverified Unverified Unverified Unverified Unverified Partially Verified Unverified Unverified Partially Verified Unverified Unverified Unverified Unverified Unverified Unverified Unverified | | |
| 20-08-404-011-0000 20-08-315-022-0000 20-19-19-051-0000 20-22-105-046-0000 20-09-316-013-0000 20-09-316-013-0000 20-09-113-037-0000 20-09-113-037-0000 20-09-113-037-0000 20-09-324-029-0000 20-09-113-031-0000 20-09-113-029-0000 20-09-113-029-0000 20-19-13-029-0000 20-19-13-029-0000 20-19-13-029-0000 20-19-13-029-0000 20-19-13-029-0000 20-19-19-029-0000 20-19-19-029-0000 20-19-09-09-0000 20-19-19-0000 20-19-19-0000 20-19-19-0000 20-19-19-0000 20-19-19-0000 20-19-19-0000 20-19-19-0000 20-16-19-025-0000 20-16-219-025-0000 20-08-428-048-0000 20-16-218-030-0000 20-16-218-030-0000 20-16-218-030-0000 20-16-218-030-0000 20-08-428-048-0000 20-16-218-030-00000 20-08-422-023-0000 20-08-422-023-0000 | 933 W 51ST ST 5343 S BISHOP ST 5644 S INDIANA AVE 6638 S MICHIGAN AVE 5333 S HALSTED ST 330 W 58TH ST 722 W 51ST ST 6556 S UNION AVE 5724 S MICHIGAN AVE 728 W 54TH PL 5003 S HALSTED ST 1232 W 50TH ST 742 W 51ST ST 1232 W 50TH ST 742 W 51ST ST 536 W 53RD PL 633 E 63RD ST 5726 S WABASH AVE 5342 S HALSTED ST 5124 S LOOMIS BLVD 5709 S MICHIGAN AVE 5749 S MICHIGAN AVE 5544 S HALSTED ST 6711 S EVANS AVE 5131 S WABASH AVE 5813 S ABERDEEN ST 817 W 54TH PL 5911 S WABASH AVE 5829 S LA SALLE ST 5424 S HALSTED ST 5740 S LA SALLE ST 5710 S LA SALLE ST 501 W 53RD PL | Owned by City | | RT-4 RS-3 RS-3 RS-3 RT-4 RM-5 RS-3 RT-4 RM-5 RS-3 RS-3 C1-2 RS-3 RS-3 RT-4 RM-5 RS-3 RS-3 RT-4 RM-5 RS-3 RS-3 RT-4 RM-5 RS-3 RS-3 RS-3 RS-3 RS-3 RS-3 RS-3 RS-3 | 20 NEW CITY 20 NEW CITY 20 WASHINGTON PARK 20 GREATER GRAND CROSSING 20 NEW CITY 20 ENGLEWOOD 20 NEW CITY 20 ENGLEWOOD 20 WASHINGTON PARK 20 NEW CITY 20 ENGLEWOOD | Unverified Unverified Unverified Unverified Unverified Unverified Partially Verified Partially Verified Partially Verified Unverified Unverified Unverified Unverified Unverified Unverified Unverified Partially Verified Partially Verified Partially Verified Unverified Unverified Unverified Unverified Unverified Partially Verified Partially Verified Partially Verified Partially Verified Unverified Unverified Unverified Unverified Unverified Unverified Partially Verified Unverified Unverified Unverified Unverified Unverified | | |
| 20-08-404-011-0000 20-08-315-022-0000 20-15-109-051-0000 20-22-105-046-0000 20-09-316-013-0000 20-09-316-013-0000 20-09-113-037-0000 20-09-113-037-0000 20-09-113-002-0000 20-09-112-002-0000 20-09-112-002-0000 20-09-113-029-0000 20-08-123-031-0000 20-08-123-031-0000 20-15-113-027-0000 20-15-113-027-0000 20-15-115-002-0000 20-15-115-002-0000 20-15-115-002-0000 20-16-219-0000 20-16-219-0000 20-16-219-0000 20-16-219-0000 20-16-218-030-0000 20-16-218-030-0000 20-16-218-030-0000 20-08-427-023-0000 20-08-427-023-0000 20-08-428-048-0000 20-16-218-030-0000 20-16-218-030-0000 20-08-427-023-0000 20-08-427-023-0000 20-08-427-023-0000 20-08-427-023-0000 20-08-427-023-0000 20-08-427-023-0000 20-08-427-023-0000 20-08-427-023-0000 20-08-427-023-0000 20-08-427-023-0000 20-08-427-023-0000 20-08-427-023-0000 20-08-427-023-0000 | 933 W 51ST ST 5343 S BISHOP ST 5644 S INDIANA AVE 6638 S MICHIGAN AVE 6638 S MICHIGAN AVE 5333 S HALSTED ST 722 W 51ST ST 6556 S UNION AVE 5724 S MICHIGAN AVE 728 W 54TH PL 5003 S HALSTED ST 1232 W 50TH ST 742 W 51ST ST 836 W 53RD PL 633 E 63RD ST 5726 S WABASH AVE 5342 S HALSTED ST 5124 S LOOMIS BLVD 5709 S MICHIGAN AVE 5342 S HALSTED ST 5143 S LOOMIS BLVD 5709 S MICHIGAN AVE 5343 S ABERDEEN ST 817 W 54TH PL 5911 S WABASH AVE 5829 S LA SALLE ST 5740 S LA SALLE ST 5740 S LA SALLE ST 501 W 54TH ST 815 W 53RD PL 5520 S EMERALD AVE | Owned by City | | RT-4 RS-3 RS-3 RS-3 RS-3 RS-3 RS-3 RS-3 RS-3 | 20 NEW CITY 20 NEW CITY 20 WASHINGTON PARK 20 GREATER GRAND CROSSING 20 NEW CITY 20 ENGLEWOOD 20 NEW CITY 20 ENGLEWOOD 20 WASHINGTON PARK 20 NEW CITY 20 WOODLAWN 20 WASHINGTON PARK 20 NEW CITY | Unverified Unverified Unverified Unverified Unverified Unverified Partially Verified Partially Verified Partially Verified Partially Verified Unverified Unverified Unverified Partially Verified Partially Verified Partially Verified Unverified Unverified Unverified Unverified Unverified Unverified Unverified Unverified Partially Verified Partially Verified Partially Verified Unverified Unverified Unverified Unverified Unverified Unverified Unverified Unverified Partially Verified Unverified Partially Verified Unverified Partially Verified Unverified Unverified Partially Verified Unverified Partially Verified Unverified Partially Verified Partially Verified | | |
| 20-08-404-011-0000 20-08-315-022-0000 20-19-19-051-0000 20-22-105-046-0000 20-09-316-013-0000 20-09-316-013-0000 20-09-113-037-0000 20-09-113-037-0000 20-09-113-037-0000 20-09-324-029-0000 20-09-113-031-0000 20-09-113-029-0000 20-09-113-029-0000 20-19-13-029-0000 20-19-13-029-0000 20-19-13-029-0000 20-19-13-029-0000 20-19-13-029-0000 20-19-19-029-0000 20-19-19-029-0000 20-19-09-09-0000 20-19-19-0000 20-19-19-0000 20-19-19-0000 20-19-19-0000 20-19-19-0000 20-19-19-0000 20-19-19-0000 20-16-19-025-0000 20-16-219-025-0000 20-08-428-048-0000 20-16-218-030-0000 20-16-218-030-0000 20-16-218-030-0000 20-16-218-030-0000 20-08-428-048-0000 20-16-218-030-00000 20-08-422-023-0000 20-08-422-023-0000 | 933 W 51ST ST 5343 S BISHOP ST 5644 S INDIANA AVE 6638 S MICHIGAN AVE 5333 S HALSTED ST 330 W 58TH ST 722 W 51ST ST 6556 S UNION AVE 5724 S MICHIGAN AVE 728 W 54TH PL 5003 S HALSTED ST 1232 W 50TH ST 742 W 51ST ST 1232 W 50TH ST 742 W 51ST ST 536 W 53RD PL 633 E 63RD ST 5726 S WABASH AVE 5342 S HALSTED ST 5124 S LOOMIS BLVD 5709 S MICHIGAN AVE 5749 S MICHIGAN AVE 5544 S HALSTED ST 6711 S EVANS AVE 5131 S WABASH AVE 5813 S ABERDEEN ST 817 W 54TH PL 5911 S WABASH AVE 5829 S LA SALLE ST 5424 S HALSTED ST 5740 S LA SALLE ST 5710 S LA SALLE ST 501 W 53RD PL | Owned by City | | RT-4 RS-3 RS-3 RS-3 RT-4 RM-5 RS-3 RT-4 RM-5 RS-3 RS-3 C1-2 RS-3 RS-3 RT-4 RM-5 RS-3 RS-3 RT-4 RM-5 RS-3 RS-3 RT-4 RM-5 RS-3 RS-3 RS-3 RS-3 RS-3 RS-3 RS-3 RS-3 | 20 NEW CITY 20 NEW CITY 20 WASHINGTON PARK 20 GREATER GRAND CROSSING 20 NEW CITY 20 ENGLEWOOD 20 NEW CITY 20 ENGLEWOOD 20 WASHINGTON PARK 20 NEW CITY 20 ENGLEWOOD | Unverified Unverified Unverified Unverified Unverified Unverified Partially Verified Partially Verified Partially Verified Unverified Unverified Unverified Unverified Unverified Unverified Unverified Partially Verified Partially Verified Partially Verified Unverified Unverified Unverified Unverified Unverified Partially Verified Partially Verified Partially Verified Partially Verified Unverified Unverified Unverified Unverified Unverified Unverified Partially Verified Unverified Unverified Unverified Unverified Unverified | | |
| 20-08-404-011-0000 20-08-315-022-0000 20-15-109-051-0000 20-22-105-046-0000 20-09-316-013-0000 20-09-316-013-0000 20-09-113-037-0000 20-09-113-037-0000 20-09-113-002-0000 20-09-112-002-0000 20-09-112-002-0000 20-09-113-029-0000 20-08-123-031-0000 20-08-123-031-0000 20-15-113-027-0000 20-15-113-027-0000 20-15-115-002-0000 20-15-115-002-0000 20-15-115-002-0000 20-16-219-0000 20-16-219-0000 20-16-219-0000 20-16-219-0000 20-16-218-030-0000 20-16-218-030-0000 20-16-218-030-0000 20-08-427-023-0000 20-08-427-023-0000 20-08-428-048-0000 20-16-218-030-0000 20-16-218-030-0000 20-08-427-023-0000 20-08-427-023-0000 20-08-427-023-0000 20-08-427-023-0000 20-08-427-023-0000 20-08-427-023-0000 20-08-427-023-0000 20-08-427-023-0000 20-08-427-023-0000 20-08-427-023-0000 20-08-427-023-0000 20-08-427-023-0000 20-08-427-023-0000 | 933 W 51ST ST 5343 S BISHOP ST 5644 S INDIANA AVE 6638 S MICHIGAN AVE 6638 S MICHIGAN AVE 5333 S HALSTED ST 722 W 51ST ST 6556 S UNION AVE 5724 S MICHIGAN AVE 728 W 54TH PL 5003 S HALSTED ST 1232 W 50TH ST 742 W 51ST ST 836 W 53RD PL 633 E 63RD ST 5726 S WABASH AVE 5342 S HALSTED ST 5124 S LOOMIS BLVD 5709 S MICHIGAN AVE 5342 S HALSTED ST 5143 S LOOMIS BLVD 5709 S MICHIGAN AVE 5343 S ABERDEEN ST 817 W 54TH PL 5911 S WABASH AVE 5829 S LA SALLE ST 5740 S LA SALLE ST 5740 S LA SALLE ST 501 W 54TH ST 815 W 53RD PL 5520 S EMERALD AVE | Owned by City | | RT-4 RS-3 RS-3 RS-3 RS-3 RS-3 RS-3 RS-3 RS-3 | 20 NEW CITY 20 NEW CITY 20 WASHINGTON PARK 20 GREATER GRAND CROSSING 20 NEW CITY 20 ENGLEWOOD 20 NEW CITY 20 ENGLEWOOD 20 WASHINGTON PARK 20 NEW CITY 20 WOODLAWN 20 WASHINGTON PARK 20 NEW CITY | Unverified Unverified Unverified Unverified Unverified Unverified Partially Verified Partially Verified Partially Verified Partially Verified Unverified Unverified Unverified Partially Verified Partially Verified Partially Verified Unverified Unverified Unverified Unverified Unverified Unverified Unverified Unverified Partially Verified Partially Verified Partially Verified Unverified Unverified Unverified Unverified Unverified Unverified Unverified Unverified Partially Verified Unverified Partially Verified Unverified Partially Verified Unverified Unverified Partially Verified Unverified Partially Verified Unverified Partially Verified Partially Verified | | |
| 20-08-404-011-0000 20-08-315-022-0000 20-19-19-051-0000 20-22-105-046-0000 20-09-316-013-0000 20-09-316-013-0000 20-09-113-037-0000 20-09-113-037-0000 20-09-113-037-0000 20-09-324-029-0000 20-09-312-002-0000 20-09-113-029-0000 20-09-113-029-0000 20-19-103-029-0000 20-19-103-029-0000 20-19-103-029-0000 20-19-103-029-0000 20-19-103-029-0000 20-19-103-029-0000 20-19-103-029-0000 20-19-103-029-0000 20-19-103-029-0000 20-19-103-029-0000 20-19-103-029-0000 20-19-207-021-0000 20-19-207-021-0000 20-18-301-002-0000 20-18-301-002-0000 20-18-301-002-0000 20-16-219-025-0000 20-16-219-025-0000 20-16-218-039-0000 20-16-218-039-0000 20-16-218-039-0000 20-16-218-039-0000 20-16-218-039-0000 20-16-218-039-0000 20-16-218-039-0000 20-08-427-023-0000 20-08-427-023-0000 20-08-314-033-0000 20-08-314-033-0000 20-08-314-033-0000 | 933 W 51ST ST 5343 S BISHOP ST 5644 S INDIANA AVE 6638 S MICHIGAN AVE 6638 S MICHIGAN AVE 5333 S HALSTED ST 722 W 51ST ST 6556 S UNION AVE 5724 S MICHIGAN AVE 728 W 54TH PL 5003 S HALSTED ST 1232 W 50TH ST 742 W 51ST ST 6736 S W 35RD PL 633 E 63RD ST 5726 S WABASH AVE 5342 S HALSTED ST 5124 S LOOMIS BLVD 5709 S MICHIGAN AVE 5709 S MICHIGAN AVE 5153 S ABERDEEN ST 817 W 54TH PL 5911 S WABASH AVE 5829 S LA SALLE ST 901 W 54TH ST 5740 S LA SALLE ST 901 W 54TH ST 815 W 53RD PL 5520 S EMERALD AVE 5536 S BISHOP ST 500 S S MERBALD AVE 5520 S EMERALD AVE 55316 S BISHOP ST 500 S S ABERDEEN ST | Owned by City | | RT-4 RS-3 RS-3 RS-3 RS-3 RS-3 RS-3 RS-3 RS-3 | 20 NEW CITY 20 NEW CITY 20 WASHINGTON PARK 20 GREATER GRAND CROSSING 20 NEW CITY 20 ENGLEWOOD 20 NEW CITY 20 ENGLEWOOD 20 NEW CITY 20 WASHINGTON PARK 20 ENGLEWOOD 20 WOODLAWN 20 NEW CITY 20 ENGLEWOOD 20 NEW CITY 20 ENGLEWOOD 20 NEW CITY 20 NEW CITY 20 ENGLEWOOD 20 NEW CITY | Unverified Unverified Unverified Unverified Unverified Unverified Partially Verified Partially Verified Partially Verified Unverified Unverified Unverified Unverified Unverified Unverified Unverified Partially Verified Partially Verified Partially Verified Unverified Unverified Unverified Unverified Unverified Partially Verified Partially Verified Partially Verified Partially Verified Unverified Unverified Unverified Unverified Unverified Unverified Unverified Partially Verified Unverified Partially Verified Unverified Unverified Partially Verified Partially Verified Partially Verified Partially Verified Partially Verified | | |
| 20-08-404-011-0000 20-08-315-022-0000 20-15-109-051-0000 20-22-105-046-0000 20-09-316-013-0000 20-09-316-013-0000 20-09-113-037-0000 20-09-113-037-0000 20-09-113-002-0000 20-09-324-029-0000 20-09-112-002-0000 20-09-113-029-0000 20-09-113-029-0000 20-08-123-031-0000 20-15-113-022-0000 20-15-113-027-0000 20-15-115-022-0000 20-15-115-002-0000 20-15-115-002-0000 20-16-219-025-0000 20-08-402-025-0000 20-08-402-025-0000 20-08-402-025-0000 20-16-218-030-0000 20-16-219-025-0000 20-08-422-023-0000 20-08-422-023-0000 20-08-422-023-0000 20-08-422-023-0000 20-08-423-031-0000 20-08-423-031-0000 20-08-423-031-0000 20-08-423-031-0000 20-08-423-031-0000 20-08-423-031-0000 20-08-423-031-0000 20-08-423-031-0000 | 933 W 51ST ST 5343 S BISHOP ST 5644 S INDIANA AVE 6638 S MICHIGAN AVE 6638 S MICHIGAN AVE 5333 S HALSTED ST 722 W 51ST ST 722 W 51ST ST 722 W 51ST ST 6556 S UNION AVE 5724 S MICHIGAN AVE 728 W 54TH PL 5003 S HALSTED ST 1232 W 50TH ST 742 W 51ST ST 836 W 53RD PL 6338 E 63RD ST 5726 S WABASH AVE 5342 S HALSTED ST 5124 S LOOMIS BLVD 5709 S MICHIGAN AVE 5342 S HALSTED ST 5141 S EVANS AVE 5153 S ABERDEEN ST 817 W 54TH PL 5829 S LA SALLE ST 501 W 54TH ST 818 W 54TH ST 819 S LA SALLE ST 501 W 54TH ST 815 W 53RD PL 5520 S EMERALD AVE 5316 S BISHOP ST 500S S ABERDEEN ST 815 W 53RD PL 5520 S EMERALD AVE 5316 S BISHOP ST 500S S ABERDEEN ST 5145 S LAFLIN ST | Owned by City | | RT-4 RS-3 RS-3 RS-3 RS-3 RS-3 RS-3 RS-3 RS-3 | 20 NEW CITY 20 NEW CITY 20 NASHINGTON PARK 20 GREATER GRAND CROSSING 20 NEW CITY 20 ENGLEWOOD 20 NEW CITY 20 ENGLEWOOD 20 NEW CITY 20 ENGLEWOOD 20 NEW CITY 20 WASHINGTON PARK 20 NEW CITY 20 WASHINGTON PARK 20 ENGLEWOOD 20 WOODLAWN 20 NEW CITY 20 ENGLEWOOD 20 NEW CITY | Unverified Unverified Unverified Vinverified Unverified Unverified Partially Verified Partially Verified Partially Verified Partially Verified Unverified Unverified Unverified Unverified Verified Partially Verified Partially Verified Unverified Unverified Unverified Unverified Unverified Unverified Unverified Partially Verified Partially Verified Partially Verified Unverified Unverified Unverified Unverified Unverified Partially Verified Partially Verified Unverified Partially Verified Unverified Unverified Unverified Unverified Unverified Unverified Unverified Partially Verified Unverified Unverified Unverified Unverified Unverified | | |
| 20-08-404-011-0000 20-08-315-022-0000 20-10-15-109-051-0000 20-10-15-109-051-0000 20-09-316-013-0000 20-09-316-013-0000 20-09-113-037-0000 20-113-039-0000 20-15-114-003-0000 20-09-324-029-0000 20-08-123-031-0000 20-09-113-029-0000 20-08-123-031-0000 20-08-123-031-0000 20-15-113-027-0000 20-15-113-027-0000 20-15-113-027-0000 20-15-113-027-0000 20-15-113-0000 20-15-113-0000 20-15-113-0000 20-15-113-0000 20-15-113-0000 20-15-113-0000 20-15-113-0000 20-15-113-0000 20-15-113-0000 20-15-113-0000 20-15-113-000000 20-16-218-030-0000 20-08-428-048-0000 20-16-218-030-0000 20-08-422-023-0000 20-08-422-023-0000 20-08-421-033-0000 20-08-216-003-0000 20-08-216-003-0000 20-08-216-003-0000 20-08-216-003-0000 20-08-216-003-0000 20-08-216-003-0000 20-08-216-003-0000 20-08-216-003-0000 20-08-30-0000 20-08-30-0000 20-08-316-033-0000 | 933 W 51ST ST 5343 S BISHOP ST 5644 S INDIANA AVE 6638 S MICHIGAN AVE 6638 S MICHIGAN AVE 5330 W 58TH ST 722 W 51ST ST 722 W 51ST ST 6556 S UNION AVE 5724 S MICHIGAN AVE 728 W 54TH PL 5003 S HALSTED ST 1232 W 50TH ST 742 W 51ST ST 836 W 53RD PL 633 E 63RD ST 5726 S WABASH AVE 5342 S HALSTED ST 5124 S LOOMIS BLVD 5709 S MICHIGAN AVE 5544 S HALSTED ST 5124 S LOOMIS BLVD 5709 S MICHIGAN AVE 5544 S HALSTED ST 6711 S EVANS AVE 55135 A ABROĐEN ST 817 W 54TH PL 5911 S WABASH AVE 5912 S WABASH AVE 5929 S LA SALLE ST 5424 S HALSTED ST 5740 S LA SALLE ST 510 U W 54TH ST 815 W 53RD PL 5520 S EMERALD AVE 5316 S BISHOP ST 5005 S ABERDEEN ST 5145 S LAFLIN ST 50330 S EMERALD AVE | Owned by City | | RT-4 RS-3 RS-3 RS-3 RS-3 RS-3 RS-3 RS-3 RS-3 | 20 NEW CITY 20 NEW CITY 20 WASHINGTON PARK 20 GREATER GRAND CROSSING 20 NEW CITY 20 ENGLEWOOD 20 NEW CITY 20 ENGLEWOOD 20 WASHINGTON PARK 20 NEW CITY | Unverified Unverified Unverified Unverified Unverified Unverified Unverified Partially Verified Partially Verified Partially Verified Unverified Unverified Unverified Unverified Unverified Partially Verified Partially Verified Partially Verified Partially Verified Unverified Unverified Unverified Unverified Partially Verified Partially Verified Partially Verified Unverified | | |
| 20-08-404-011-0000 20-08-315-022-0000 20-15-109-051-0000 20-22-105-046-0000 20-09-316-013-0000 20-09-316-013-0000 20-09-113-037-0000 20-09-113-037-0000 20-09-324-029-0000 20-09-324-029-0000 20-09-112-002-0000 20-09-113-029-0000 20-09-113-029-0000 20-15-113-029-0000 20-15-113-027-0000 20-15-113-027-0000 20-15-113-027-0000 20-15-113-027-0000 20-15-113-027-0000 20-15-301-0000 20-15-301-0000 20-15-301-0000 20-16-218-030-0000 20-16-218-030-0000 20-16-218-030-0000 20-16-218-030-0000 20-16-218-030-0000 20-16-218-030-0000 20-16-218-030-0000 20-16-218-030-0000 20-08-427-023-0000 20-08-427-023-0000 20-08-314-033-0000 20-08-314-033-0000 20-08-316-033-0000 20-08-316-033-0000 20-08-316-033-0000 20-08-316-033-0000 20-08-316-033-0000 20-08-316-033-0000 20-08-316-033-0000 | 933 W 51ST ST 5343 S BISHOP ST 5644 S INDIANA AVE 6638 S MICHIGAN AVE 5333 S HALSTED ST 330 W 58TH ST 722 W 51ST ST 6556 S UNION AVE 5724 S MICHIGAN AVE 728 W 54TH PL 5003 S HALSTED ST 1232 W 50TH ST 742 W 51ST ST 6736 S W 35RD PL 633 E 63RD ST 5726 S WABASH AVE 5342 S HALSTED ST 5124 S LOOMIS BLVD 5709 S MICHIGAN AVE 5709 S MICHIGAN AVE 5153 S ABERDEEN ST 817 W 54TH PL 5911 S WABASH AVE 5829 S LA SALLE ST 901 W 54TH ST 5740 S LA SALLE ST 901 W 54TH ST 815 W 53RD PL 5520 S EMERALD AVE 5316 S BISHOP ST 500 S ABERDEEN ST 815 W 53RD PL 5520 S EMERALD AVE 5316 S BISHOP ST 500 S ABERDEEN ST 5145 S LAFLIN ST 5330 S EMERALD AVE 5330 S EMERALD AVE 5330 S ABERDEEN ST | Owned by City | | RT-4 RS-3 RS-3 RS-3 RS-3 RS-3 RS-3 RS-3 RS-3 | 20 NEW CITY 20 NEW CITY 20 WASHINGTON PARK 20 GREATER GRAND CROSSING 20 NEW CITY 20 ENGLEWOOD 20 NEW CITY 20 ENGLEWOOD 20 NEW CITY 20 WOODLAWN 20 WASHINGTON PARK 20 NEW CITY 20 NEW CITY 20 NEW CITY 20 NEW CITY 20 WASHINGTON PARK 20 ENGLEWOOD 20 WOODLAWN 20 NEW CITY 20 WASHINGTON PARK 20 ENGLEWOOD 20 WOODLAWN 20 NEW CITY 20 NEW CITY 20 NEW CITY 20 NEW CITY 20 ENGLEWOOD 20 NEW CITY | Unverified Unverified Unverified Unverified Unverified Unverified Partially Verified Partially Verified Partially Verified Partially Verified Unverified Partially Verified Partially Verified Partially Verified Partially Verified Unverified | | |
| 20-08-404-011-0000 20-08-315-022-0000 20-15-109-051-0000 20-22-105-046-0000 20-09-316-013-0000 20-09-316-013-0000 20-09-113-037-0000 20-09-113-037-0000 20-09-113-002-0000 20-09-113-002-0000 20-09-113-022-0000 20-09-113-022-0000 20-08-123-031-0000 20-08-123-031-0000 20-15-113-022-0000 20-15-113-022-0000 20-15-113-022-0000 20-15-115-002-0000 20-15-115-002-0000 20-15-115-002-0000 20-16-219-025-0000 20-08-402-025-0000 20-08-402-025-0000 20-08-402-025-0000 20-08-402-025-0000 20-08-402-025-0000 20-08-410-031-0000 20-16-219-025-0000 20-08-428-048-0000 20-08-428-048-0000 20-08-428-048-0000 20-08-428-048-0000 20-08-314-033-00000 20-08-316-033-00000 20-08-316-033-00000 20-08-417-003-00000 20-08-417-003-00000 20-08-417-003-00000 20-08-417-003-00000 20-08-417-003-00000 20-08-417-003-00000 20-08-417-003-00000 | 933 W 51ST ST 5343 S BISHOP ST 5644 S INDIANA AVE 6638 S MICHIGAN AVE 6638 S MICHIGAN AVE 5333 S HALSTED ST 722 W 51ST ST 722 W 51ST ST 722 W 51ST ST 725 S UNION AVE 5724 S MICHIGAN AVE 728 W 54TH PL 5003 S HALSTED ST 1232 W 50TH ST 742 W 51ST ST 836 W 53RD PL 633 E 63RD ST 5726 S WABASH AVE 5342 S HALSTED ST 5124 S LOOMIS BLVD 5709 S MICHIGAN AVE 5342 S HALSTED ST 5141 S EVANS AVE 5153 S ABERDEEN ST 817 W 54TH PL 5829 S LA SALLE ST 501 W 54TH ST 818 W 53RD PL 5829 S LA SALLE ST 501 S SALLE ST 514 S LA SALLE ST 515 S SALLE ST 514 S LA SALLE ST 515 S SALLE ST 515 S SALLE ST 514 S LA SALLE ST 515 S SALLE ST | Owned by City | | RT-4 RS-3 RS-3 RS-3 RS-3 RS-3 RS-3 RS-3 RS-3 | 20 NEW CITY 20 NEW CITY 20 WASHINGTON PARK 20 GREATER GRAND CROSSING 20 NEW CITY 20 ENGLEWOOD 20 NEW CITY 20 ENGLEWOOD 20 WASHINGTON PARK 20 NEW CITY 20 WOODLAWN 20 WASHINGTON PARK 20 NEW CITY 20 WOODLAWN 20 WASHINGTON PARK 20 ENGLEWOOD 20 WOODLAWN 20 NEW CITY | Unverified Unverified Unverified Unverified Unverified Partially Verified Partially Verified Partially Verified Partially Verified Unverified Partially Verified Partially Verified Partially Verified Unverified | | |
| 20-08-404-011-0000 20-08-315-022-0000 20-19-19-051-0000 20-19-19-051-0000 20-19-19-061-0000 20-09-316-013-0000 20-09-316-013-0000 20-09-113-037-0000 20-19-114-003-0000 20-09-113-003-0000 20-09-113-002-0000 20-09-113-002-0000 20-09-113-029-0000 20-08-123-031-0000 20-09-113-029-0000 20-113-029-0000 20-113-029-0000 20-113-029-0000 20-18-113-027-0000 20-18-113-027-0000 20-18-113-027-0000 20-18-113-027-0000 20-18-113-027-0000 20-18-113-027-0000 20-18-113-027-0000 20-18-303-031-0000 20-18-303-031-0000 20-18-303-031-0000 20-18-301-002-0000 20-18-301-002-0000 20-18-301-002-0000 20-18-218-038-0000 20-18-218-038-0000 20-18-218-038-0000 20-08-418-038-0000 20-08-316-033-0000 20-08-316-033-0000 20-08-316-033-0000 20-08-316-033-0000 20-08-316-033-0000 20-08-417-003-0000 20-08-417-003-0000 20-08-405-006-0000 20-16-605-042-0000 | 933 W 51ST ST 5343 S BISHOP ST 5644 S INDIANA AVE 6638 S MICHIGAN AVE 5333 S HALSTED ST 330 W 58TH ST 722 W 51ST ST 6556 S UNION AVE 5724 S MICHIGAN AVE 5724 S MICHIGAN AVE 728 W 54TH PL 5003 S HALSTED ST 1232 W 50TH ST 742 W 51ST ST 836 W 53RD PL 633 E 63RD ST 5726 S WABASH AVE 5342 S HALSTED ST 5124 S LOOMIS BLVD 5709 S MICHIGAN AVE 5544 S HALSTED ST 6711 S EVANS AVE 5544 S HALSTED ST 6711 S EVANS AVE 5544 S HALSTED ST 5740 S LA SALLE ST 512 S SABERDEEN ST 815 W 53RD PL 5520 S EMERALD AVE 5316 S BISHOP ST 5005 S ABERDEEN ST 5145 S LAFLIN ST 5330 S EMERALD AVE 5305 S ABERDEEN ST 5145 S LAFLIN ST 5330 S EMERALD AVE 5305 S ABERDEEN ST 5145 S LAFLIN ST 5330 S EMERALD AVE 5305 S ABERDEEN ST 5145 S LAFLIN ST 5330 S EMERALD AVE 5305 S ABERDEEN ST 5145 S LAFLIN ST 5330 S EMERALD AVE 5305 S ABERDEEN ST 5145 S LAFLIN ST 5330 S EMERALD AVE 5305 S ABERDEEN ST 5145 S LAFLIN ST 5330 S EMERALD AVE 5305 S ABERDEEN ST 5145 S LAFLIN ST 5322 S LAFAVETTE AVE | Owned by City | | RT-4 RS-3 RS-3 RS-3 RT-4 RM-5 RS-3 RS-3 RT-4 RM-5 RS-3 B3-2 RS-3 B3-3 RT-4 RM-5 RS-3 B3-2 RS-3 RS-3 RS-3 RS-3 RS-3 RS-3 RS-3 RS-3 | 20 NEW CITY 20 NEW CITY 20 WASHINGTON PARK 20 GREATER GRAND CROSSING 20 NEW CITY 20 ENGLEWOOD 20 NEW CITY 20 ENGLEWOOD 20 WASHINGTON PARK 20 NEW CITY | Unverified Unverified Unverified Unverified Unverified Unverified Unverified Partially Verified Partially Verified Partially Verified Unverified Unverified Unverified Unverified Unverified Unverified Partially Verified Partially Verified Partially Verified Unverified Unverified Unverified Unverified Unverified Partially Verified Partially Verified Partially Verified Partially Verified Unverified | | |
| 20-08-404-011-0000 20-08-315-022-0000 20-15-109-051-0000 20-22-105-046-0000 20-09-316-013-0000 20-09-316-013-0000 20-09-113-037-0000 20-09-113-037-0000 20-09-113-002-0000 20-09-113-002-0000 20-09-113-022-0000 20-09-113-022-0000 20-08-123-031-0000 20-08-123-031-0000 20-15-113-022-0000 20-15-113-022-0000 20-15-113-022-0000 20-15-115-002-0000 20-15-115-002-0000 20-15-115-002-0000 20-16-219-025-0000 20-08-402-025-0000 20-08-402-025-0000 20-08-402-025-0000 20-08-402-025-0000 20-08-402-025-0000 20-08-410-031-0000 20-16-219-025-0000 20-08-428-048-0000 20-08-428-048-0000 20-08-428-048-0000 20-08-428-048-0000 20-08-314-033-00000 20-08-316-033-00000 20-08-316-033-00000 20-08-417-003-00000 20-08-417-003-00000 20-08-417-003-00000 20-08-417-003-00000 20-08-417-003-00000 20-08-417-003-00000 20-08-417-003-00000 | 933 W 51ST ST 5343 S BISHOP ST 5644 S INDIANA AVE 6638 S MICHIGAN AVE 6638 S MICHIGAN AVE 5333 S HALSTED ST 722 W 51ST ST 722 W 51ST ST 722 W 51ST ST 725 S UNION AVE 5724 S MICHIGAN AVE 728 W 54TH PL 5003 S HALSTED ST 1232 W 50TH ST 742 W 51ST ST 836 W 53RD PL 633 E 63RD ST 5726 S WABASH AVE 5342 S HALSTED ST 5124 S LOOMIS BLVD 5709 S MICHIGAN AVE 5342 S HALSTED ST 5141 S EVANS AVE 5153 S ABERDEEN ST 817 W 54TH PL 5829 S LA SALLE ST 501 W 54TH ST 818 W 53RD PL 5829 S LA SALLE ST 501 S SALLE ST 514 S LA SALLE ST 515 S SALLE ST 514 S LA SALLE ST 515 S SALLE ST 515 S SALLE ST 514 S LA SALLE ST 515 S SALLE ST | Owned by City | | RT-4 RS-3 RS-3 RS-3 RS-3 RS-3 RS-3 RS-3 RS-3 | 20 NEW CITY 20 NEW CITY 20 WASHINGTON PARK 20 GREATER GRAND CROSSING 20 NEW CITY 20 ENGLEWOOD 20 NEW CITY 20 ENGLEWOOD 20 WASHINGTON PARK 20 NEW CITY 20 WOODLAWN 20 WASHINGTON PARK 20 NEW CITY 20 WOODLAWN 20 WASHINGTON PARK 20 ENGLEWOOD 20 WOODLAWN 20 NEW CITY | Unverified Unverified Unverified Unverified Unverified Partially Verified Partially Verified Partially Verified Partially Verified Unverified Partially Verified Partially Verified Partially Verified Unverified | | |
| 20-08-404-011-0000 20-08-315-022-0000 20-19-19-051-0000 20-19-19-051-0000 20-19-19-061-0000 20-09-316-013-0000 20-09-316-013-0000 20-09-113-037-0000 20-19-114-003-0000 20-09-113-003-0000 20-09-113-002-0000 20-09-113-002-0000 20-09-113-029-0000 20-08-123-031-0000 20-09-113-029-0000 20-113-029-0000 20-113-029-0000 20-113-029-0000 20-18-113-027-0000 20-18-113-027-0000 20-18-113-027-0000 20-18-113-027-0000 20-18-113-027-0000 20-18-113-027-0000 20-18-113-027-0000 20-18-303-031-0000 20-18-303-031-0000 20-18-303-031-0000 20-18-301-002-0000 20-18-301-002-0000 20-18-301-002-0000 20-18-218-038-0000 20-18-218-038-0000 20-18-218-038-0000 20-08-418-038-0000 20-08-316-033-0000 20-08-316-033-0000 20-08-316-033-0000 20-08-316-033-0000 20-08-316-033-0000 20-08-417-003-0000 20-08-417-003-0000 20-08-405-006-0000 20-16-605-042-0000 | 933 W 51ST ST 5343 S BISHOP ST 5644 S INDIANA AVE 6638 S MICHIGAN AVE 5333 S HALSTED ST 330 W 58TH ST 722 W 51ST ST 6556 S UNION AVE 5724 S MICHIGAN AVE 5724 S MICHIGAN AVE 728 W 54TH PL 5003 S HALSTED ST 1232 W 50TH ST 742 W 51ST ST 836 W 53RD PL 633 E 63RD ST 5726 S WABASH AVE 5342 S HALSTED ST 5124 S LOOMIS BLVD 5709 S MICHIGAN AVE 5544 S HALSTED ST 6711 S EVANS AVE 5544 S HALSTED ST 6711 S EVANS AVE 5544 S HALSTED ST 5740 S LA SALLE ST 512 S SABERDEEN ST 815 W 53RD PL 5520 S EMERALD AVE 5316 S BISHOP ST 5005 S ABERDEEN ST 5145 S LAFLIN ST 5330 S EMERALD AVE 5305 S ABERDEEN ST 5145 S LAFLIN ST 5330 S EMERALD AVE 5305 S ABERDEEN ST 5145 S LAFLIN ST 5330 S EMERALD AVE 5305 S ABERDEEN ST 5145 S LAFLIN ST 5330 S EMERALD AVE 5305 S ABERDEEN ST 5145 S LAFLIN ST 5330 S EMERALD AVE 5305 S ABERDEEN ST 5145 S LAFLIN ST 5330 S EMERALD AVE 5305 S ABERDEEN ST 5145 S LAFLIN ST 5330 S EMERALD AVE 5305 S ABERDEEN ST 5145 S LAFLIN ST 5322 S LAFAVETTE AVE | Owned by City | | RT-4 RS-3 RS-3 RS-3 RT-4 RM-5 RS-3 RS-3 RT-4 RM-5 RS-3 B3-2 RS-3 B3-3 RT-4 RM-5 RS-3 B3-2 RS-3 RS-3 RS-3 RS-3 RS-3 RS-3 RS-3 RS-3 | 20 NEW CITY 20 NEW CITY 20 WASHINGTON PARK 20 GREATER GRAND CROSSING 20 NEW CITY 20 ENGLEWOOD 20 NEW CITY 20 ENGLEWOOD 20 WASHINGTON PARK 20 NEW CITY | Unverified Unverified Unverified Unverified Unverified Unverified Unverified Partially Verified Partially Verified Partially Verified Unverified Unverified Unverified Unverified Unverified Unverified Partially Verified Partially Verified Partially Verified Unverified Unverified Unverified Unverified Unverified Partially Verified Partially Verified Partially Verified Partially Verified Unverified | | |
| 20-08-404-011-0000 20-08-315-022-0000 20-15-109-051-0000 20-12-105-046-0000 20-09-316-013-0000 20-113-033-0000 20-113-033-0000 20-114-003-0000 20-09-113-003-0000 20-09-113-002-0000 20-09-113-029-0000 20-09-113-029-0000 20-08-123-031-0000 20-08-123-031-0000 20-15-113-029-0000 20-15-113-029-0000 20-15-113-029-0000 20-15-115-002-0000 20-15-115-002-0000 20-15-115-002-0000 20-16-219-025-0000 20-08-402-025-0000 20-08-402-025-0000 20-08-402-025-0000 20-08-402-025-0000 20-08-402-025-0000 20-08-402-025-0000 20-08-419-035-0000 20-08-419-035-0000 20-08-419-035-0000 20-08-419-035-0000 20-08-316-033-0000 20-08-316-033-0000 20-08-417-003-0000 20-08-417-003-0000 20-08-417-003-0000 20-08-417-003-0000 20-08-417-003-0000 20-08-417-003-0000 20-08-417-003-0000 20-08-417-003-0000 20-08-413-036-0000 20-08-413-036-0000 20-08-313-036-0000 20-08-313-036-0000 | 933 W 51ST ST 5343 S BISHOP ST 5644 S INDIANA AVE 6638 S MICHIGAN AVE 6638 S MICHIGAN AVE 5333 S HALSTED ST 722 W 51ST ST 722 W 51ST ST 722 W 51ST ST 722 W 51ST ST 723 W 54TH PL 5003 S HALSTED ST 1232 W 50TH ST 742 W 51ST ST 836 W 53RD PL 6338 E 63RD ST 5726 S WABASH AVE 5342 S HALSTED ST 1243 L 00MIS BLVD 5709 S MICHIGAN AVE 5342 S HALSTED ST 5124 S LOOMIS BLVD 5709 S MICHIGAN AVE 5343 S ABERDEEN ST 817 W 54TH PL 5113 S ABERDEEN ST 817 W 54TH PL 522 S LA SALLE ST 5424 S HALSTED ST 5424 S HALSTED ST 5436 S LA SALLE ST 5445 S LA SALLE ST 501 W 54TH ST 815 W 53RD PL 5320 S EMERALD AVE 5316 S BISHOP ST 500S S ABERDEEN ST 5145 S LAFLIN ST 5330 S EMERALD AVE 5330 S LAFLIN ST 5330 S EMERALD AVE 5330 S LAFLIN ST 5322 S LAFAIN ST 5330 S LAFLIN ST 5330 S LAFLIN ST 5330 S LAFLIN ST 5330 S LAFLIN ST 5344 S UNION AVE | Owned by City | | RT-4 RS-3 RS-3 RS-3 RS-3 RS-3 RS-3 RS-3 RS-3 | 20 NEW CITY 20 NEW CITY 20 WASHINGTON PARK 20 GREATER GRAND CROSSING 20 NEW CITY 20 ENGLEWOOD 20 NEW CITY 20 ENGLEWOOD 20 WASHINGTON PARK 20 NEW CITY 20 WOODLAWN 20 WASHINGTON PARK 20 NEW CITY 20 WOODLAWN 20 WASHINGTON PARK 20 ENGLEWOOD 20 WOODLAWN 20 NEW CITY 20 NEW CI | Unverified Unverified Unverified Unverified Vnerified Partially Verified Partially Verified Partially Verified Partially Verified Partially Verified Unverified Unverified Unverified Partially Verified Partially Verified Partially Verified Unverified Unverified Unverified Unverified Unverified Unverified Unverified Partially Verified Partially Verified Partially Verified Unverified Partially Verified Unverified Partially Verified Unverified Partially Verified Unverified Partially Verified Unverified | | |
| 20-08-404-011-0000 20-08-315-022-0000 20-10-15-109-051-0000 20-10-15-109-051-0000 20-09-316-013-0000 20-09-316-013-0000 20-09-113-037-0000 20-09-113-037-0000 20-09-113-037-0000 20-09-113-002-0000 20-09-113-002-0000 20-09-113-002-0000 20-09-113-002-0000 20-09-113-002-0000 20-113-002-0000 20-113-002-0000 20-113-002-0000 20-113-002-0000 20-113-002-0000 20-113-002-0000 20-113-002-0000 20-113-002-0000 20-113-002-0000 20-113-002-0000 20-113-002-0000 20-113-002-0000 20-113-002-0000 20-113-002-0000 20-113-002-0000 20-113-002-0000 20-113-002-0000 20-113-002-0000 20-113-002-0000 20-113-002-0000 20-113-003-0000 20-113-003-0000 20-113-003-0000 20-113-003-0000 20-08-113-003-0000 20-08-113-003-0000 20-08-113-003-0000 20-08-117-003-0000 20-08-117-003-0000 20-08-117-003-0000 20-08-117-003-0000 20-08-118-003-0000 20-08-113-036-0000 20-08-113-036-0000 20-16-113-036-0000 20-16-113-036-0000 20-16-113-036-0000 20-16-113-036-0000 | 933 W 51ST ST 5343 S BISHOP ST 5644 S INDIANA AVE 6638 S MICHIGAN AVE 5333 S HALSTED ST 330 W 58TH ST 722 W 51ST ST 6556 S UNION AVE 5724 S MICHIGAN AVE 5724 S MICHIGAN AVE 728 W 54TH PL 5003 S HALSTED ST 1232 W 50TH ST 742 W 51ST ST 1232 W 50TH ST 742 W 51ST ST 836 W 53RD PL 633 E 63RD ST 5726 S WABASH AVE 5342 S HALSTED ST 5726 S WABASH AVE 5342 S HALSTED ST 5124 S LOOMIS BLVD 5709 S MICHIGAN AVE 5544 S HALSTED ST 6711 S EVANS AVE 5153 S ABERDEEN ST 817 W 54TH PL 5911 S WABASH AVE 5829 S LA SALLE ST 5424 S HALSTED ST 5740 S LA SALLE ST 901 W 54TH ST 815 W 53RD PL 5520 S EMERALD AVE 5305 S ABERDEEN ST 5145 S LAFLIN ST 5153 S ABERDEEN ST 5145 S LAFLIN ST 5150 S SABERDEEN ST 5145 S LAFLIN ST 5150 S ABERDEEN ST 5145 S LAFLIN ST 5005 S ABERDEEN ST 5145 S LAFLIN ST 5303 S EMERALD AVE 5305 S ABERDEEN ST 5445 W 51ST ST 5922 S LAFAVETTE AVE 5330 S LAFLIN ST 5744 S UNION AVE | Owned by City | | RT-4 RS-3 RS-3 RS-3 RT-4 RM-5 RS-3 RS-3 RT-4 RM-5 RS-3 B3-2 RS-3 C1-2 RT-4 RM-5 RS-3 B3-2 RS-3 RS-3 RS-3 RS-3 RS-3 RS-3 RS-3 RS-3 | 20 NEW CITY 20 NEW CITY 20 WASHINGTON PARK 20 GREATER GRAND CROSSING 20 NEW CITY 20 ENGLEWOOD 20 NEW CITY 20 ENGLEWOOD 20 WASHINGTON PARK 20 NEW CITY 20 WOODLAWN 20 WASHINGTON PARK 20 NEW CITY 20 NE | Unverified Unverified Unverified Unverified Unverified Unverified Partially Verified Partially Verified Partially Verified Unverified Unverified Unverified Unverified Unverified Unverified Unverified Partially Verified Partially Verified Partially Verified Unverified Unverified Unverified Unverified Unverified Unverified Unverified Partially Verified Partially Verified Partially Verified Unverified Partially Verified Partially Verified Partially Verified | | |
| 20-08-404-011-0000 20-08-315-022-0000 20-15-109-051-0000 20-15-109-051-0000 20-09-316-013-0000 20-09-316-013-0000 20-09-113-037-0000 20-113-037-0000 20-09-113-037-0000 20-09-113-037-0000 20-09-113-037-0000 20-09-113-037-0000 20-09-113-037-0000 20-09-113-037-0000 20-09-113-037-0000 20-113-037-0000 20-15-113-037-0000 20-15-113-037-0000 20-15-113-037-0000 20-15-113-037-0000 20-15-113-037-0000 20-15-113-037-0000 20-15-113-037-0000 20-15-113-037-0000 20-15-113-037-0000 20-15-113-037-0000 20-16-219-025-0000 20-16-219-025-0000 20-16-219-025-0000 20-16-219-035-0000 20-16-219-035-0000 20-16-219-035-0000 20-08-437-035-0000 20-08-437-035-0000 20-08-314-033-0000 20-08-314-033-0000 20-08-316-033-0000 20-08-417-003-0000 20-08-417-003-0000 20-08-417-003-0000 20-08-417-003-0000 20-08-413-036-0000 20-08-413-036-0000 20-08-413-036-0000 20-08-413-036-0000 20-16-113-036-0000 20-16-113-036-0000 20-16-113-036-0000 20-16-113-036-0000 20-16-100-037-0000 | 933 W 51ST ST 5343 S BISHOP ST 5644 S INDIANA AVE 6638 S MICHIGAN AVE 5333 S HALSTED ST 330 W 58TH ST 722 W 51ST ST 6556 S UNION AVE 5724 S MICHIGAN AVE 728 W 54TH PL 5003 S HALSTED ST 1232 W 50TH ST 742 W 51ST ST 836 W 53RD PL 633 E 63RD ST 5726 S WABASH AVE 5342 S HALSTED ST 5124 S LOOMIS BLVD 5709 S MICHIGAN AVE 5342 S HASTED ST 5124 S LOOMIS BLVD 5709 S MICHIGAN AVE 5435 S ABERDEEN ST 817 W 54TH PL 5911 S WABASH AVE 5829 S LA SALLE ST 901 W 54TH ST 5740 S LA SALLE ST 901 W 54TH ST 815 W 53RD PL 5520 S EMERALD AVE 5316 S BISHOP ST 5130 S S ABERDEEN ST 815 W 53RD PL 5520 S EMERALD AVE 5316 S BISHOP ST 5330 S LAFAVETTE AVE | Owned by City | | RT-4 RS-3 RS-3 RS-3 RS-3 RS-3 RS-3 RS-3 RS-3 | 20 NEW CITY 20 NEW CITY 20 WASHINGTON PARK 20 GREATER GRAND CROSSING 20 NEW CITY 20 ENGLEWOOD 20 NEW CITY 20 ENGLEWOOD 20 NEW CITY 20 WOODLAWN 20 WASHINGTON PARK 20 NEW CITY 20 NEW CITY 20 NEW CITY 20 WASHINGTON PARK 20 ENGLEWOOD 20 WOODLAWN 20 NEW CITY 20 WASHINGTON PARK 20 ENGLEWOOD 20 NEW CITY 20 NEW CITY 20 ENGLEWOOD 20 NEW CITY 20 | Unverified Unverified Unverified Unverified Unverified Vorverified Partially Verified Partially Verified Partially Verified Partially Verified Unverified Partially Verified Partially Verified Partially Verified Unverified Partially Verified | | |
| 20-08-404-011-0000 20-08-315-022-0000 20-15-109-051-0000 20-12-105-046-0000 20-09-316-013-0000 20-113-033-0000 20-113-033-0000 20-114-003-0000 20-09-113-032-0000 20-09-113-002-0000 20-09-113-022-0000 20-09-113-022-0000 20-09-113-022-0000 20-08-12-003-0000 20-15-113-022-0000 20-15-113-022-0000 20-15-113-022-0000 20-15-113-022-0000 20-15-113-022-0000 20-15-113-022-0000 20-16-219-023-0000 20-16-219-023-0000 20-08-402-020-0000 20-08-402-020-0000 20-08-402-020-0000 20-08-402-020-0000 20-08-413-031-0000 20-08-413-031-0000 20-08-413-031-0000 20-08-413-031-0000 20-08-413-031-0000 20-08-413-031-0000 20-08-413-031-0000 20-08-413-031-0000 20-08-413-031-0000 20-08-413-031-0000 20-08-413-031-0000 20-08-413-031-0000 20-08-413-031-0000 20-08-413-031-0000 20-08-413-031-0000 20-08-413-031-0000 20-08-413-031-0000 20-08-413-031-0000 20-08-413-031-0000 20-08-413-031-0000 20-08-413-031-0000 20-08-413-031-0000 20-08-413-031-0000 20-08-413-031-0000 20-08-413-031-0000 20-08-413-031-0000 20-08-413-031-0000 20-08-413-031-0000 20-08-413-031-0000 20-08-413-031-0000 20-08-413-031-0000 20-08-413-031-0000 20-08-413-031-0000 20-08-413-031-0000 20-08-413-031-0000 20-08-413-031-0000 20-08-413-031-0000 20-08-413-031-0000 | 933 W 51ST ST 5343 S BISHOP ST 5644 S INDIANA AVE 6638 S MICHIGAN AVE 6638 S MICHIGAN AVE 5333 S HALSTED ST 722 W 51ST ST 722 W 51ST ST 722 W 51ST ST 722 W 51ST ST 723 W 51ST ST 724 S W 54TH PL 5003 S HALSTED ST 1232 W 50TH ST 742 W 51ST ST 836 W 53RD PL 633 E 63RD ST 742 W 51ST ST 836 W 53RD PL 633 E 63RD ST 5726 S WABASH AVE 5342 S HALSTED ST 5124 S LOOMIS BLVD 5709 S MICHIGAN AVE 5343 S HALSTED ST 5141 S EVANS AVE 5133 S ABERDEEN ST 817 W 54TH PL 5191 S WABASH AVE 5829 S LA SALLE ST 5424 S HALSTED ST 5424 S HALSTED ST 5426 S RISHOP ST 5005 S ABERDEEN ST 815 W 53RD PL 5320 S EMERALD AVE 5316 S BISHOP ST 5005 S ABERDEEN ST 5145 S LAFLIN ST 5330 S EMERALD AVE 5316 S BISHOP ST 5305 S ABERDEEN ST 845 W 51ST ST 5922 S LAFAIN ST 5330 S LAFLIN ST 5330 S LAFLIN ST 5744 S UNION AVE 5514 S EMERALD AVE 5314 S EMERALD AVE 5315 ST PL | Owned by City | | RT-4 RS-3 RS-3 RS-3 RS-3 RS-3 RS-3 RS-3 RS-3 | 20 NEW CITY 20 NEW CITY 20 WASHINGTON PARK 20 GREATER GRAND CROSSING 20 NEW CITY 20 ENGLEWOOD 20 NEW CITY 20 ENGLEWOOD 20 WASHINGTON PARK 20 NEW CITY 20 WOODLAWN 20 WASHINGTON PARK 20 NEW CITY 20 WOODLAWN 20 WASHINGTON PARK 20 ENGLEWOOD 20 WOODLAWN 20 NEW CITY | Unverified Unverified Unverified Unverified Vinverified Partially Verified Partially Verified Partially Verified Partially Verified Unverified Unverified Unverified Unverified Unverified Partially Verified Partially Verified Unverified Unverified Unverified Unverified Unverified Unverified Partially Verified Partially Verified Unverified Partially Verified Unverified Partially Verified Unverified Unverified Unverified Unverified Unverified Partially Verified Unverified Unverified Unverified Unverified | | |
| 20-08-404-011-0000 20-08-315-022-0000 20-10-10-09-051-0000 20-22-105-046-0000 20-09-316-013-0000 20-09-316-013-0000 20-09-113-037-0000 20-09-113-037-0000 20-09-113-037-0000 20-09-324-029-0000 20-09-324-029-0000 20-09-113-029-0000 20-09-113-029-0000 20-09-113-029-0000 20-09-113-029-0000 20-15-113-029-0000 20-15-113-027-0000 20-15-113-027-0000 20-15-113-027-0000 20-15-113-027-0000 20-08-420-09000 20-08-409-0000 20-08-409-0000 20-16-218-039-0000 20-16-218-039-0000 20-16-218-039-0000 20-16-218-039-0000 20-16-218-039-0000 20-16-219-025-0000 20-08-428-048-0000 20-16-219-025-0000 20-08-428-048-0000 20-08-302-0000 20-08-302-0000 20-08-302-0000 20-08-302-0000 20-08-302-0000 20-08-313-0000 20-08-313-036-0000 20-08-313-036-0000 20-16-113-036-0000 20-16-113-036-0000 20-16-113-036-0000 20-08-420-027-0000 | 933 W 51ST ST 5343 S BISHOP ST 5644 S INDIANA AVE 6638 S MICHIGAN AVE 5333 S HALSTED ST 330 W 58TH ST 722 W 51ST ST 722 W 51ST ST 6556 S UNION AVE 5724 S MICHIGAN AVE 728 W 51ST ST 1232 W 50TH ST 742 W 54TH PL 5003 S HALSTED ST 1232 W 50TH ST 742 W 51ST ST 836 W 53RD PL 633 E 63RD ST 5726 S WABASH AVE 5342 S HALSTED ST 5124 S LOOMIS BLVD 5709 S MICHIGAN AVE 5749 S MICHIGAN AVE 5345 S HALSTED ST 6711 S EVANS AVE 5133 S ABERDEEN ST 817 W 54TH PL 5911 S WABASH AVE 5829 S LA SALLE ST 5424 S HALSTED ST 5740 S LA SALLE ST 901 W 54TH ST 815 W 53RD PL 5520 S EMERALD AVE 5305 S ABERDEEN ST 5145 S LAFLIN ST 5005 S ABERDEEN ST 5145 S LAFLIN ST 5030 S EMERALD AVE 5330 S EMERALD AVE 5330 S LAFLIN ST 5744 S UNION AVE 5514 S EMERALD AVE | Owned by City | | RT-4 RS-3 RS-3 RS-3 RS-3 RT-4 RM-5 RS-3 RS-3 RT-4 RM-5 RS-3 B3-2 RS-3 C1-2 RT-4 RM-5 RS-3 RS-3 RS-3 RS-3 RS-3 RS-3 RS-3 RS-3 | 20 NEW CITY 20 NEW CITY 20 WASHINGTON PARK 20 GREATER GRAND CROSSING 20 NEW CITY 20 ENGLEWOOD 20 NEW CITY 20 ENGLEWOOD 20 WASHINGTON PARK 20 NEW CITY | Unverified Unverified Unverified Unverified Unverified Unverified Partially Verified Partially Verified Partially Verified Unverified Unverified Unverified Unverified Unverified Unverified Partially Verified Partially Verified Partially Verified Unverified Unverified Unverified Unverified Unverified Partially Verified Partially Verified Partially Verified Unverified | | |
| 20-08-404-011-0000 20-08-315-022-0000 20-15-109-051-0000 20-12-105-046-0000 20-09-316-013-0000 20-09-316-013-0000 20-09-113-037-0000 20-113-037-0000 20-09-113-037-0000 20-09-113-037-0000 20-09-113-002-0000 20-09-113-029-0000 20-08-123-031-0000 20-15-113-027-0000 20-15-113-027-0000 20-15-113-027-0000 20-15-113-027-0000 20-15-113-027-0000 20-15-113-027-0000 20-15-113-027-0000 20-15-113-027-0000 20-15-113-027-0000 20-15-113-027-0000 20-15-113-027-0000 20-16-219-021-0000 20-16-219-021-0000 20-16-219-025-0000 20-16-219-025-0000 20-16-219-025-0000 20-16-219-025-0000 20-16-219-025-0000 20-16-219-025-0000 20-16-219-025-0000 20-16-219-025-0000 20-16-219-025-0000 20-16-219-025-0000 20-16-219-03-0000 20-08-427-023-0000 20-08-427-023-0000 20-08-417-003-0000 20-08-314-033-0000 20-08-314-033-0000 20-08-314-033-0000 20-08-315-036-0000 20-16-113-036-0000 20-16-113-036-0000 20-16-113-036-0000 20-16-113-036-0000 20-16-113-036-0000 20-08-421-0227-0000 20-08-421-0227-0000 20-08-421-0227-0000 20-08-421-0227-0000 20-08-421-0227-0000 20-08-421-0227-0000 20-08-421-0227-0000 20-08-421-0227-0000 | 933 W 51ST ST 5343 S BISHOP ST 5644 S INDIANA AVE 6638 S MICHIGAN AVE 6638 S MICHIGAN AVE 5333 S HALSTED ST 320 W 58TH ST 722 W 51ST ST 6556 S UNION AVE 728 W 54TH PL 5003 S HALSTED ST 1232 W 50TH ST 742 W 51ST ST 836 W 53RD PL 633 E 63RD ST 5726 S WABASH AVE 5342 S HALSTED ST 5124 S LOOMIS BLVD 5709 S MICHIGAN AVE 5749 S MICHIGAN AVE 5759 S MICHIGAN AVE 5769 S LA SALLE ST 5760 S LA SALLE ST 5760 S LA SALLE ST 5760 S A BERDEEN ST 5769 S MICHIGAN AVE 5316 S BISHOP ST 5306 S ABERDEEN ST 5145 S LAFLIN ST 5330 S LAFROVERN ST 5764 S UNION AVE 5514 S EMERALD AVE 5330 S LAFLIN ST 5764 S UNION AVE 5514 S EMERALD AVE 5330 S LAFLIN ST 5764 S UNION AVE 5514 S EMERALD AVE 5330 S LAFLIN ST 5764 S UNION AVE 5514 S EMERALD AVE 5330 S LAFLIN ST 5764 S UNION AVE 5514 S EMERALD AVE 5330 S LAFLIN ST 5764 S UNION AVE 5514 S EMERALD AVE 5330 S LAFLIN ST 5764 S UNION AVE 5514 S EMERALD AVE 5330 S LAFLIN ST 5764 S UNION AVE 5514 S EMERALD AVE 5330 S LAFLIN ST 5764 S UNION AVE 5514 S EMERALD AVE 5330 S LAFLIN ST 5764 S UNION AVE 5514 S EMERALD AVE 5330 S LAFLIN ST 5764 S UNION AVE 5515 S STEWART AVE | Owned by City | | RT-4 RS-3 RS-3 RS-3 RS-3 RS-3 RS-3 RS-3 RS-3 | 20 NEW CITY 20 NEW CITY 20 WASHINGTON PARK 20 GREATER GRAND CROSSING 20 NEW CITY 20 ENGLEWOOD 20 NEW CITY 20 ENGLEWOOD 20 NEW CITY 20 WOODLAWN 20 WASHINGTON PARK 20 NEW CITY 20 WASHINGTON PARK 20 ENGLEWOOD 20 WOODLAWN 20 NEW CITY 20 ROBER CITY 20 ENGLEWOOD 20 NEW CITY 20 ENGLEWOOD 20 NEW CITY | Unverified Unverified Unverified Unverified Unverified Vnverified Partially Verified Partially Verified Partially Verified Partially Verified Unverified Partially Verified Partially Verified Partially Verified Partially Verified Unverified | | |
| 20-08-404-011-0000 20-08-315-022-0000 20-10-15-109-051-0000 20-10-15-109-051-0000 20-09-316-013-0000 20-09-316-013-0000 20-09-316-013-0000 20-09-113-037-0000 20-15-114-005-0000 20-09-324-029-0000 20-08-123-031-0000 20-09-113-029-0000 20-08-123-031-0000 20-08-123-031-0000 20-08-20-205-0000 20-15-113-027-0000 20-15-113-027-0000 20-18-20-205-0000 20-18-303-031-0000 20-18-115-002-0000 20-18-20-205-0000 20-18-303-031-0000 20-18-20-205-0000 20-18-205-0000 20-18-205-0000 20-18-205-0000 20-18-205-0000 20-18-205-0000 20-18-205-0000 20-18-205-0000 20-18-205-0000 20-18-303-0000 20-18-303-0000 20-18-303-0000 20-18-303-0000 20-18-303-0000 20-18-303-0000 20-18-303-0000 20-18-303-0000 20-18-303-0000 20-08-313-036-0000 20-08-313-036-0000 20-16-100-037-0000 20-16-100-037-0000 20-16-100-037-0000 20-16-100-037-0000 20-16-100-037-0000 20-16-100-037-0000 20-16-100-037-0000 20-16-100-037-0000 20-16-100-037-0000 20-16-100-037-0000 20-16-100-037-0000 20-16-100-037-0000 20-16-100-037-0000 20-08-425-025-0000 20-08-425-025-0000 20-08-425-025-0000 20-08-425-025-0000 20-08-425-025-0000 20-08-425-025-0000 20-08-425-025-0000 20-08-425-025-0000 20-08-425-025-0000 | 933 W 51ST ST 5343 S BISHOP ST 5644 S INDIANA AVE 6638 S MICHIGAN AVE 6538 S MICHIGAN AVE 5333 S HALSTED ST 330 W 58TH ST 722 W 51ST ST 6556 S UNION AVE 55724 S MICHIGAN AVE 728 W 51T ST 1232 W 50TH ST 742 W 51T ST 1232 W 50TH ST 742 W 51T ST 1232 W 50TH ST 742 W 51ST ST 1232 W 50TH ST 1234 S LASALLE ST 134 S LASALLE ST 135 A SABRODEN ST 135 S ABERDEEN ST 135 S ABERDEEN ST 1345 S LAFLIN ST 1350 S EMERALD AVE 1330 S LAFLIN ST 15744 S UNION AVE 1514 S EMERALD AVE 1314 S LAFLIN ST 15744 S UNION AVE 1514 S EMERALD AVE 1142 W GARFIELD BILD 118 W 51ST PL 130 W 53RD PL 1529 S STEWART AVE 522 S LA SALLE ST | Owned by City | | RT-4 RS-3 RS-3 RS-3 RS-3 RS-3 RS-3 RS-3 RS-3 | 20 NEW CITY 20 NEW CITY 20 WASHINGTON PARK 20 GREATER GRAND CROSSING 20 NEW CITY 20 ENGLEWOOD 20 NEW CITY 20 ENGLEWOOD 20 WASHINGTON PARK 20 NEW CITY 20 WOODLAWN 20 WASHINGTON PARK 20 ENGLEWOOD 20 WASHINGTON PARK 20 EW CITY 20 NEW CIT | Unverified Unverified Unverified Unverified Unverified Unverified Partially Verified Partially Verified Partially Verified Partially Verified Unverified Unverified Unverified Unverified Partially Verified Partially Verified Partially Verified Partially Verified Partially Verified Partially Verified Unverified | | |
| 20-08-404-011-0000 20-08-315-022-0000 20-15-109-051-0000 20-12-105-046-0000 20-09-316-013-0000 20-09-316-013-0000 20-09-113-037-0000 20-113-037-0000 20-09-113-037-0000 20-09-113-037-0000 20-09-113-002-0000 20-09-113-029-0000 20-08-123-031-0000 20-15-113-027-0000 20-15-113-027-0000 20-15-113-027-0000 20-15-113-027-0000 20-15-113-027-0000 20-15-113-027-0000 20-15-113-027-0000 20-15-113-027-0000 20-15-113-027-0000 20-15-113-027-0000 20-15-113-027-0000 20-16-219-021-0000 20-16-219-021-0000 20-16-219-025-0000 20-16-219-025-0000 20-16-219-025-0000 20-16-219-025-0000 20-16-219-025-0000 20-16-219-025-0000 20-16-219-025-0000 20-16-219-025-0000 20-16-219-025-0000 20-16-219-025-0000 20-16-219-03-0000 20-08-427-023-0000 20-08-427-023-0000 20-08-417-003-0000 20-08-314-033-0000 20-08-314-033-0000 20-08-314-033-0000 20-08-315-036-0000 20-16-113-036-0000 20-16-113-036-0000 20-16-113-036-0000 20-16-113-036-0000 20-16-113-036-0000 20-08-421-0227-0000 20-08-421-0227-0000 20-08-421-0227-0000 20-08-421-0227-0000 20-08-421-0227-0000 20-08-421-0227-0000 20-08-421-0227-0000 20-08-421-0227-0000 | 933 W 51ST ST 5343 S BISHOP ST 5644 S INDIANA AVE 6638 S MICHIGAN AVE 6638 S MICHIGAN AVE 5333 S HALSTED ST 320 W 58TH ST 722 W 51ST ST 6556 S UNION AVE 728 W 54TH PL 5003 S HALSTED ST 1232 W 50TH ST 742 W 51ST ST 836 W 53RD PL 633 E 63RD ST 5726 S WABASH AVE 5342 S HALSTED ST 5124 S LOOMIS BLVD 5709 S MICHIGAN AVE 5749 S MICHIGAN AVE 5759 S MICHIGAN AVE 5769 S LA SALLE ST 5760 S LA SALLE ST 5760 S LA SALLE ST 5760 S A BERDEEN ST 5769 S MICHIGAN AVE 5316 S BISHOP ST 5306 S ABERDEEN ST 5145 S LAFLIN ST 5330 S LAFROVERN ST 5764 S UNION AVE 5514 S EMERALD AVE 5330 S LAFLIN ST 5764 S UNION AVE 5514 S EMERALD AVE 5330 S LAFLIN ST 5764 S UNION AVE 5514 S EMERALD AVE 5330 S LAFLIN ST 5764 S UNION AVE 5514 S EMERALD AVE 5330 S LAFLIN ST 5764 S UNION AVE 5514 S EMERALD AVE 5330 S LAFLIN ST 5764 S UNION AVE 5514 S EMERALD AVE 5330 S LAFLIN ST 5764 S UNION AVE 5514 S EMERALD AVE 5330 S LAFLIN ST 5764 S UNION AVE 5514 S EMERALD AVE 5330 S LAFLIN ST 5764 S UNION AVE 5514 S EMERALD AVE 5330 S LAFLIN ST 5764 S UNION AVE 5514 S EMERALD AVE 5330 S LAFLIN ST 5764 S UNION AVE 5515 S STEWART AVE | Owned by City | | RT-4 RS-3 RS-3 RS-3 RS-3 RS-3 RS-3 RS-3 RS-3 | 20 NEW CITY 20 NEW CITY 20 WASHINGTON PARK 20 GREATER GRAND CROSSING 20 NEW CITY 20 ENGLEWOOD 20 NEW CITY 20 ENGLEWOOD 20 NEW CITY 20 WOODLAWN 20 WASHINGTON PARK 20 NEW CITY 20 WASHINGTON PARK 20 ENGLEWOOD 20 WOODLAWN 20 NEW CITY 20 ROBER CITY 20 ENGLEWOOD 20 NEW CITY 20 ENGLEWOOD 20 NEW CITY | Unverified Unverified Unverified Unverified Unverified Vnverified Partially Verified Partially Verified Partially Verified Partially Verified Unverified Partially Verified Partially Verified Partially Verified Partially Verified Unverified | | |

| 20-16-221-011-0000 | | | | | | |
|-----------------------------------------------------------------------------------------------------------------------------------------------------------------------------------------------------------------------------------------------------------------------------------------------------------------------------------------------------------------------------------------------------------------------------------------------------------------------------------------------------------------------------------------------------------------------------------------------------------------------------------------------------------------------------------------------------------------------------------------------------------------------------------------------------------------------------------------------------------------------------------------------------------------------------------------------------------------------------------------------------------------------------------------------------------------------------------------|------------------------------------------------------------------------------------------------------------------------------------------------------------------------------------------------------------------------------------------------------------------------------------------------------------------------------------------------------------------------------------------------------------------------------------------------------------------------------------------------------------------------------------------------------------------------------------------------------------------------------------------------------------------------------------------------------------------------------------------------------------------------------------------|-----------------------------------------------------------------------------------------------------------------------------------------------------------------------------------------------------------------------------------------------------------------------------------------------------------------------------------------------------------------------------------------------------------------------------------------------------------------------------------------------------------------------------------------------------------------------------------------------------------------------------------------------------------------------------------------------------------------------------------------------------------------------------------------------------------------------------------------------------------------------------------------------------------------------------------------------------------------------------------------------------------------------------------------------------------------------------------------------------------------------------------------------------------------------------------------------------------|----------------------------------------------------------------------------------------------------------------------------------------------|--------------------------------------------------------------------------------------------------------------------------------------------------------------------------------------------------------------------------------------------------------------------------------------------------------------------------------------------------------------------------------------------------------------------------------------------------------------------------------------------------------------------------------------------------------------------------------------------------------------------------------------------------------------------------------------------------------------------------------------------------------------------------------------------------------------------------------------------------------------------------------------------------------------------------------------------------------------------------------------------------------------------------------------------------------------------------------------------------------------------------------------------------------------------------------------------------------------------------------------------------------------------------------------------------------------------------------------------------------------------------------------------------------------------------------------------------------------------------------------------------------------------------------------------------------------------------------------------------------------------------------------------------------------------------------------------------------------------------------------------------------------------------------------------------------------------------------------------------------------------------------------------------------------------------------------------------------------------------------------------------------------------------------------------------------------------------------------------------------------------------------|--------------------------------------------------------------------------------------------------------------------------------------------------------------------------------------------------------------------------------------------------------------------------------------------------------------------------------------------------------------------------------------------------------------------------------------------------------------------------------------------------------------------------------------------------------------------------------------------------------------------------------------------------------------------------------------------------------------------------------------------------------------------------------------------------------------------------------------------------------------------------------------------------------------------------------------------------------------------------------------------------------------------------------------------------------------------------------------------------------------------------------------------------------------------------------------------------------------------------------------------------------------------------------------------------------------------------------------------------------------------------------------------------------------------------------------------------------------------------------------------------------------------------------------------------------------------------------------------------------------------------------------------------------------------------------------------------------------------------------------------------------------------------------------------------------------------------------------------------------------------------------------------------------------------------------------------------------------------------------------------------------------------------------------------------------------------------------------------------------------------------------|-----------------------------------------------------|
| | 5757 S LAFAYETTE AVE | Owned by City - | RS-3 | 20 WASHINGTON PARK | Partially Verified - | - |
| 20-08-409-003-0000 | 5207 S MAY ST | Owned by City - | RS-3 | 20 NEW CITY | Unverified - | - |
| 20-08-415-046-0000 | 5350 S MAY ST | Owned by City - | RS-3 | 20 NEW CITY | Unverified - | - |
| 20-23-109-047-0000 | 6468 S UNIVERSITY AVE | Owned by City - | B1-2 | 20 WOODLAWN | Unverified - | - |
| 20-08-127-043-0000 | 1410 W 51ST ST | Owned by City - | B3-2 | 20 NEW CITY | Partially Verified - | - |
| 20-16-217-002-0000 | 5803 S PRINCETON AVE | Owned by City - | RS-3 | 20 ENGLEWOOD | Unverified - | - |
| 20-17-207-004-0000 | 5521 S GREEN ST | Owned by City - | RS-3 | 20 ENGLEWOOD | Partially Verified - | - |
| 20-08-313-034-0000 20-16-213-009-0000 | 5326 S LAFLIN ST 5723 S LA SALLE ST | Owned by City - Owned by City - | RS-3 RS-3 | 20 NEW CITY 20 ENGLEWOOD | Unverified - Partially Verified - | - |
| 20-08-216-044-0000 | 1040 W 51ST ST | Owned by City - | B3-2 | 20 NEW CITY | Unverified - | |
| 20-08-403-023-0000 | 5145 S CARPENTER ST | Owned by City - | RS-3 | 20 NEW CITY | Partially Verified - | |
| 20-16-405-001-0000 | 5901 S LA SALLE ST | Owned by City - | RS-3 | 20 ENGLEWOOD | Unverified - | - |
| 20-08-219-035-0000 | 816 W 50TH PL | Owned by City - | RS-3 | 20 NEW CITY | Unverified - | - |
| 20-16-220-044-0000 | 5824 S LAFAYETTE AVE | Owned by City - | RS-3 | 20 WASHINGTON PARK | Unverified - | - |
| 20-16-101-043-0000 | 5520 S UNION AVE | Owned by City - | RS-3 | 20 ENGLEWOOD | Unverified - | - |
| 20-16-219-044-0000 | 5760 S PERRY AVE | Owned by City - | M1-1 | 20 WASHINGTON PARK | Unverified - | - |
| 20-08-215-002-0000 | 5005 S MAY ST | Owned by City - | RS-3 | 20 NEW CITY | Unverified - | - |
| 20-15-408-008-0000 | 6141 S DR MARTIN LUTHER KING JR DR | Owned by City - | RM-5 | 20 WOODLAWN | Partially Verified - | - |
| 20-15-404-006-0000 | 6000 S ST LAWRENCE AVE | Owned by City - | RM-5 | 20 WOODLAWN | Partially Verified - | - |
| 20-09-316-011-0000 20-08-403-018-0000 | 5329 S HALSTED ST | Owned by City - | C1-2 | 20 NEW CITY | Unverified - Unverified - | - |
| 20-08-403-018-0000 | 5131 S CARPENTER ST 5344 S HALSTED ST | Owned by City - Owned by City - | RS-3 C1-2 | 20 NEW CITY 20 NEW CITY | Partially Verified - | |
| 20-16-402-006-0000 | 337 W 59TH PL | Owned by City - | RS-3 | 20 ENGLEWOOD | Partially Verified - | _ |
| 20-17-207-009-0000 | 5545 S GREEN ST | Owned by City - | RS-3 | 20 ENGLEWOOD | Unverified - | - |
| 20-16-219-051-0000 | 140 W 59TH ST | Owned by City - | RS-3 | 20 ENGLEWOOD | Partially Verified - | - |
| 20-17-214-011-0000 | 5637 S PEORIA ST | Owned by City - | RS-3 | 20 ENGLEWOOD | Partially Verified - | - |
| 20-08-407-010-0000 | 831 W 51ST PL | Owned by City - | RS-3 | 20 NEW CITY | Partially Verified - | - |
| 20-08-410-022-0000 | 5253 S ABERDEEN ST | Owned by City - | RS-3 | 20 NEW CITY | Partially Verified - | - |
| 20-08-402-012-0000 | 5129 S ABERDEEN ST | Owned by City - | RS-3 | 20 NEW CITY | Unverified - | - |
| 20-16-122-029-0000 | 5846 S LOWE AVE | Owned by City - | RS-3 | 20 ENGLEWOOD | Unverified - | - |
| 20-16-404-013-0000 | 5941 S WENTWORTH AVE | Owned by City - | C1-1 | 20 ENGLEWOOD | Unverified - | - |
| 20-22-402-043-0000 | 551 E 67TH ST | Owned by City - | B3-2 | 20 WOODLAWN | Partially Verified - | - |
| 20-16-406-036-0000 20-08-410-007-0000 | 5928 S STATE ST 5215 S ABERDEEN ST | Owned by City - Owned by City - | C1-2 RS-3 | 20 WASHINGTON PARK 20 NEW CITY | Unverified - Unverified - | - |
| 20-16-100-032-0000 | 5633 S HALSTED ST | Owned by City - | C1-2 | 20 ENGLEWOOD | Partially Verified - | |
| 20-09-308-031-0000 | 5230 S EMERALD AVE | Owned by City - | RS-3 | 20 NEW CITY | Partially Verified - | |
| 20-16-115-026-0000 | 5710 S WALLACE ST | Owned by City - | M1-2 | 20 ENGLEWOOD | Partially Verified - | - |
| 20-08-130-016-0000 | 5041 S THROOP ST | Owned by City - | RS-3 | 20 NEW CITY | Unverified - | - |
| 20-22-203-007-0000 | 549 E 63RD ST | Owned by City - | B3-3 | 20 WOODLAWN | Partially Verified - | - |
| 20-08-302-035-0000 | 5138 S BISHOP ST | Owned by City - | RS-3 | 20 NEW CITY | Unverified - | - |
| 20-16-219-010-0000 | 5761 S LA SALLE ST | Owned by City - | RS-3 | 20 ENGLEWOOD | Unverified - | - |
| 20-08-426-021-0000 | 5416 S MORGAN ST | Owned by City - | RS-3 | 20 NEW CITY | Unverified - | - |
| 20-16-220-021-0000 | 5819 S PERRY AVE | Owned by City - | RS-3 | 20 WASHINGTON PARK | Unverified - | - |
| 20-16-216-017-0000 | 317 W 58TH ST | Owned by City - | RS-3 | 20 ENGLEWOOD | Unverified - | - |
| 20-08-217-040-0000 | 1018 W 51ST ST | Owned by City - Owned by City - | B3-2 RS-3 | 20 NEW CITY 20 NEW CITY | Unverified - Partially Verified - | - |
| 20-08-428-018-0000 20-08-218-043-0000 | 815 W 54TH ST 900 W 50TH PL | Owned by City - | RS-3 | 20 NEW CITY | Partially Verified - | |
| 20-08-310-023-0000 | 5201 S LAFLIN ST | Owned by City - | RS-3 | 20 NEW CITY | Unverified - | _ |
| 20-09-308-007-0000 | 5217 S HALSTED ST | Owned by City - | C1-2 | 20 NEW CITY | Partially Verified - | - |
| 20-08-415-044-0000 | 5354 S MAY ST | Owned by City - | RS-3 | 20 NEW CITY | Unverified - | - |
| 20-16-401-009-0000 | 5925 S PRINCETON AVE | Owned by City - | RS-3 | 20 ENGLEWOOD | Partially Verified - | - |
| 20-08-416-015-0000 | 5339 S MAY ST | Owned by City - | RS-3 | 20 NEW CITY | Unverified - | - |
| 20-15-300-016-0000 | 5918 S WABASH AVE | Owned by City - | RT-4 | 20 WASHINGTON PARK | Partially Verified - | - |
| 20-22-407-065-0000 20-08-125-044-0000 | 6700 S DR MARTIN LUTHER KING JR DR 1508 W 51ST ST | Owned by City - Owned by City - | M1-2 B3-2 | 20 GREATER GRAND CROSSING 20 NEW CITY | Partially Verified - Unverified - | - |
| 20-15-101-007-0000 | 5551 S WABASH AVE | Owned by City - | RT-4 | 20 WASHINGTON PARK | Partially Verified - | |
| 20-23-218-005-0000 | 1414 E 65TH PL | Owned by City - | RM-5 | 20 WOODLAWN | Unverified - | _ |
| 20-16-408-020-0000 | 246 W 60TH ST | Owned by City - | RS-3 | 20 ENGLEWOOD | Partially Verified - | - |
| 20-08-216-004-0000 | 5007 S ABERDEEN ST | Owned by City - | RS-3 | 20 NEW CITY | Unverified - | - |
| 20-22-403-002-0000 | 640 E 67TH ST | Owned by City - | RT-4 | 20 WOODLAWN | Partially Verified - | - |
| 20-16-404-034-0000 | 5942 S LA SALLE ST | Owned by City - | RS-3 | 20 ENGLEWOOD | Unverified - | - |
| | | | | | | |
| 20-16-115-002-0000 | 5703 S LOWE AVE | Owned by City - | RS-3 | 20 ENGLEWOOD | Partially Verified - | - |
| 20-09-325-012-0000 | 614 W 54TH PL | Owned by City - | RS-3 | 20 NEW CITY | Partially Verified - | - |
| 20-09-325-012-0000 20-16-221-041-0000 | 614 W 54TH PL 5834 S STATE ST | Owned by City - Owned by City - | RS-3 C1-2 | 20 NEW CITY 20 WASHINGTON PARK | Partially Verified - Unverified - | - - - |
| 20-09-325-012-0000 20-16-221-041-0000 20-15-412-001-0000 | 614 W 54TH PL 5834 S STATE ST 601 E 61ST ST | Owned by City - Owned by City - Owned by City - | RS-3 C1-2 B2-1 | 20 NEW CITY 20 WASHINGTON PARK 20 WOODLAWN | Partially Verified - Unverified - Unverified - | - - - - |
| 20-09-325-012-0000 20-16-221-041-0000 | 614 W 54TH PL 5834 S STATE ST | Owned by City - Owned by City - | RS-3 C1-2 | 20 NEW CITY 20 WASHINGTON PARK | Partially Verified - Unverified - | - - - - - |
| 20-09-325-012-0000 20-16-221-041-0000 20-15-412-001-0000 20-15-117-019-0000 | 614 W 54TH PL 5834 S STATE ST 601 E 61ST ST 5720 S CALUMET AVE | Owned by City - Owned by City - Owned by City - Owned by City - | RS-3 C1-2 B2-1 RM-5 | 20 NEW CITY 20 WASHINGTON PARK 20 WOODLAWN 20 WASHINGTON PARK | Partially Verified - Unverified - Unverified - Unverified - | - - - - - |
| 20-09-325-012-0000 20-16-221-041-0000 20-15-412-001-0000 20-15-117-019-0000 20-16-102-057-0000 | 614 W 54TH PL 5834 5 STATE ST 601 E 61ST ST 5720 S CALUMET AVE 5530 S LOWE AVE | Owned by City - | RS-3 C1-2 B2-1 RM-5 RS-3 | 20 NEW CITY 20 WASHINGTON PARK 20 WOODLAWN 20 WASHINGTON PARK 20 ENGLEWOOD | Partially Verified - Unverified - Unverified - Unverified - Partially Verified - | - - - - - - - |
| 20-09-325-012-0000 20-16-221-041-0000 20-15-412-001-0000 20-15-117-019-0000 20-16-102-057-0000 20-08-401-036-0000 20-08-216-014-0000 20-08-216-014-0000 | 614 W S4TH PL 5834 S STATE ST 601 E 61ST ST 5720 S CALUMET AVE 5530 S LOWE AVE 5132 S ABERDEEN ST 5035 S ABERDEEN ST 854 W 52ND ST | Owned by City - | RS-3 C1-2 B2-1 RM-5 RS-3 RS-3 RS-3 | 20 NEW CITY 20 WASHINGTON PARK 20 WOODLAWN 20 WASHINGTON PARK 20 ENGLEWOOD 20 NEW CITY 20 NEW CITY 20 NEW CITY | Partially Verified - Unverified - Unverified - Unverified - Partially Verified - Unverified - Unverified - Unverified - | - - - - - - - - |
| 20-09-325-012-0000 20-16-221-041-0000 20-15-412-001-0000 20-15-117-019-0000 20-16-102-057-0000 20-08-216-014-0000 20-08-216-014-0000 20-08-407-018-0000 20-16-219-002-0000 | 614 W 54TH PL 5834 S 5TATE ST 601 E 615T ST 5720 S CALUMET AVE 5530 S LOWE AVE 5132 S ABERDEEN ST 5035 S ABERDEEN ST 5854 W 52ND ST 5741 S LA SALLE ST | Owned by City | RS-3 C1-2 B2-1 RM-5 RS-3 RS-3 RS-3 RS-3 | 20 NEW CITY 20 WASHINGTON PARK 20 WOODLAWN 20 WASHINGTON PARK 20 ENGLEWOOD 20 NEW CITY 20 NEW CITY 20 NEW CITY 20 NEW CITY 20 EWGLEWOOD | Partially Verified - Unverified - Unverified - Partially Verified - Unverified - Unverified - Unverified - Unverified - Unverified - Unverified - | - - - - - - - - - - - |
| 20-09-325-012-0000 20-16-221-041-0000 20-15-412-001-0000 20-15-117-019-0000 20-16-102-057-0000 20-08-401-036-0000 20-08-401-018-0000 20-08-407-018-0000 20-16-219-002-0000 20-08-309-027-0000 | 614 W S4TH PL 5834 S STATE ST 601 E 61ST ST 5720 S CALUMET AVE 5530 S LOWE AVE 5132 S ABERDEEN ST 5035 S ABERDEEN ST 584 W 52ND ST 5741 S LA SALLE ST 5116 S BISHOP ST | Owned by City - | RS-3 C1-2 B2-1 RM-5 RS-3 RS-3 RS-3 RS-3 RS-3 | 20 NEW CITY 20 WASHINGTON PARK 20 WOODLAWN 20 WASHINGTON PARK 20 ENGLEWOOD 20 NEW CITY 20 NEW CITY 20 NEW CITY 20 ENGLEWOOD 20 NEW CITY | Partially Verified Unverified - Unverified - Unverified - Partially Verified - Unverified - | - - - - - - - - - - - |
| 20-09-325-012-0000 20-16-221-041-0000 20-15-117-019-0000 20-15-117-019-0000 20-16-102-057-0000 20-08-216-014-0000 20-08-216-014-0000 20-08-209-0000 20-16-219-002-0000 20-08-302-027-0000 20-08-303-017-0000 | 614 W S4TH PL 5834 S STATE ST 601 E 61ST ST 5720 S CALUMET AVE 530 S LOWE AVE 5132 S ABERDEEN ST 5035 S ABERDEEN ST 584 W 52ND ST 5741 S LA SALLE ST 5116 S BISHOP ST 5129 S CARPENTER ST | Owned by City | RS-3 C1-2 B2-1 RM-5 RS-3 RS-3 RS-3 RS-3 RS-3 RS-3 | 20 NEW CITY 20 WASHINGTON PARK 20 WOODLAWN 20 WASHINGTON PARK 20 ENGLEWOOD 20 NEW CITY 20 NEW CITY 20 NEW CITY 20 ENGLEWOOD 20 NEW CITY 20 ENGLEWOOD 20 NEW CITY 20 NEW CITY | Partially Verified Unverified Unverified Unverified Partially Verified Unverified | - - - - - - - - - - - |
| 20-09-325-012-0000 20-16-221-041-0000 20-15-117-019-0000 20-15-117-019-0000 20-16-102-057-0000 20-08-401-036-0000 20-08-216-014-0000 20-08-302-0020 20-08-302-027-0000 20-08-302-027-0000 20-08-403-017-0000 20-22-205-029-0000 | 614 W S4TH PL 5834 S STATE ST 601 E 61ST ST 5720 S CALUMET AVE 5530 S LOWE AVE 5132 S ABERDEEN ST 5035 S ABERDEEN ST 584 W 52ND ST 5741 S LA SALLE ST 5116 S BISHOP ST | Owned by City | RS-3 C1-2 B2-1 RM-5 RS-3 RS-3 RS-3 RS-3 RS-3 RS-3 RS-3 | 20 NEW CITY 20 WASHINGTON PARK 20 WOODLAWN 20 WASHINGTON PARK 20 ENGLEWOOD 20 NEW CITY 20 NEW CITY 20 NEW CITY 20 ENGLEWOOD 20 NEW CITY | Partially Verified Unverified - Unverified - Unverified - Partially Verified - Unverified - | |
| 20-09-325-012-0000 20-16-221-041-0000 20-15-412-001-0000 20-15-117-019-0000 20-16-102-057-0000 20-08-401-036-0000 20-08-401-018-0000 20-08-407-018-0000 20-08-407-018-0000 20-08-403-017-0000 20-08-403-017-0000 20-08-403-017-0000 20-08-409-018-0000 20-08-409-018-0000 | 614 W S4TH PL 5834 S STATE ST 601 E 61ST ST 5720 S CALUMET AVE 5530 S LOWE AVE 5132 S ABERDEEN ST 5035 S ABERDEEN ST 584 W 52ND ST 5741 S LA SALLE ST 5116 S BISHOP ST 5129 S CARPENTER ST 6330 S LANGLEY AVE 5204 S ABERDEEN ST | Owned by City | RS-3 C1-2 B2-1 RM-5 RS-3 RS-3 RS-3 RS-3 RS-3 RS-3 | 20 NEW CITY 20 WASHINGTON PARK 20 WOODLAWN 20 WASHINGTON PARK 20 ENGLEWOOD 20 NEW CITY 20 NEW CITY 20 NEW CITY 20 EWC LITY 20 EWC LITY 20 EWC LITY 20 NEW CITY 20 WOODLAWN 20 NEW CITY | Partially Verified Unverified Unverified Unverified Partially Verified Unverified | |
| 20-09-325-012-0000 20-16-221-041-0000 20-15-117-019-0000 20-15-117-019-0000 20-16-102-057-0000 20-08-401-036-0000 20-08-216-014-0000 20-08-302-0020 20-08-302-027-0000 20-08-302-027-0000 20-08-403-017-0000 20-22-205-029-0000 | 614 W S4TH PL 5834 S STATE ST 601 E 61ST ST 5720 S CALUMET AVE 5530 S LOWE AVE 5132 S ABERDEEN ST 5035 S ABERDEEN ST 5035 S ABERDEEN ST 5741 S LA SALLE ST 5116 S BISHOP ST 5129 S CARPENTER ST 6330 S LANGLEY AVE | Owned by City | RS-3 C1-2 B2-1 RM-5 RS-3 RS-3 RS-3 RS-3 RS-3 RS-3 RS-3 RS-3 | 20 NEW CITY 20 WASHINGTON PARK 20 WOODLAWN 20 WASHINGTON PARK 20 ENGLEWOOD 20 NEW CITY 20 NEW CITY 20 NEW CITY 20 EWGLEWOOD 20 NEW CITY 20 EWGLEWOOD 20 NEW CITY | Partially Verified Unverified Unverified Unverified Partially Verified Unverified | |
| 20-09-325-012-0000 20-16-221-041-0000 20-15-412-001-0000 20-15-117-019-0000 20-16-102-057-0000 20-08-401-036-0000 20-08-401-036-0000 20-08-407-018-0000 20-08-202-0000 20-08-202-0000 20-08-202-20000 20-08-202-205-0000 20-08-403-017-0000 20-22-205-029-0000 20-08-403-017-0000 20-08-403-017-0000 | 614 W S4TH PL 5834 S STATE ST 601 E 61ST ST 5720 S CALUMET AVE 530 S LOWE AVE 5132 S ABERDEEN ST 5035 S ABERDEEN ST 5035 S ABERDEEN ST 5741 S LA SALLE ST 5116 S BISHOP ST 5129 S CARPENTER ST 6330 S LANGLEY AVE 5204 S ABERDEEN ST | Owned by City | RS-3 C1-2 B2-1 RM-5 RS-3 RS-3 RS-3 RS-3 RS-3 RS-3 RS-3 RS-3 | 20 NEW CITY 20 WASHINGTON PARK 20 WOODLAWN 20 WASHINGTON PARK 20 ENGLEWOOD 20 NEW CITY 20 NEW CITY 20 NEW CITY 20 ENGLEWOOD 20 NEW CITY | Partially Verified Unverified Unverified Dunverified Unverified | |
| 20-09-325-012-0000 20-16-221-041-0000 20-15-412-001-0000 20-15-117-019-0000 20-16-102-057-0000 20-08-401-036-0000 20-08-401-036-0000 20-08-407-018-0000 20-08-403-012-0000 20-08-202-0000 20-08-202-0000 20-08-403-017-0000 20-22-05-029-0000 20-08-409-025-0000 20-08-409-017-0000 20-16-221-0010-0000 20-16-221-0010-0000 20-16-221-005-0000 20-09-308-028-0000 | 614 W S4TH PL 5834 S STATE ST 601 E 61ST ST 5720 S CALUMET AVE 5530 S LOWE AVE 5132 S ABERDEEN ST 5035 S ABERDEEN ST 5035 S ABERDEEN ST 5741 S LA SALLE ST 5116 S BISHOP ST 5129 S CARPENTER ST 6330 S LANGLEY AVE 5204 S ABERDEEN ST 834 W S1ST PL 5759 S PERRY AVE 5747 S LARAYETTE AVE 5222 S EMERALD AVE | Owned by City | RS-3 C1-2 B2-1 RM-5 RS-3 RS-3 RS-3 RS-3 RS-3 RS-3 RS-3 RS-3 | 20 NEW CITY 20 WASHINGTON PARK 20 WOODLAWN 20 WASHINGTON PARK 20 ENGLEWOOD 20 NEW CITY 20 WOODLAWN 20 NEW CITY 20 WASHINGTON PARK 20 NEW CITY | Partially Verified Unverified Partially Verified Partially Verified Unverified Unverifie | |
| 20-09-325-012-0000 20-16-221-041-0000 20-15-117-010-0000 20-15-117-019-0000 20-16-102-057-0000 20-08-401-036-0000 20-08-216-014-0000 20-08-216-014-0000 20-08-302-027-0000 20-08-302-027-0000 20-08-403-017-0000 20-08-409-025-0000 20-08-409-025-0000 20-16-221-005-0000 20-16-221-005-0000 20-08-428-041-0000 20-08-428-041-0000 | 614 W S4TH PL 5834 S STATE ST 601 E 61ST ST 5720 S CALUMET AVE 5530 S LOWE AVE 5132 S ABERDEEN ST 5035 S ABERDEEN ST 5045 S ABERDEEN ST 5741 S LA SALLE ST 5116 S BISHOP ST 5129 S CARPENTER ST 6330 S LANGLEY AVE 5204 S ABERDEEN ST 834 W S1ST PL 5759 S PERRY AVE 5747 S LAFAVETTE AVE 5222 S EMBRALD AVE 5406 S HALSTED ST | Owned by City | RS-3 C1-2 B2-1 RM-5 RS-3 RS-3 RS-3 RS-3 RS-3 RT-4 RS-3 RS-3 RS-3 RS-3 RS-3 RS-3 RS-3 RS-3 | 20 NEW CITY 20 WASHINGTON PARK 20 WOODLAWN 20 WASHINGTON PARK 20 ENGLEWOOD 20 NEW CITY 20 WOODLAWN 20 NEW CITY 20 NEW CITY 20 WASHINGTON PARK 20 WASHINGTON PARK 20 NEW CITY 20 NEW CITY 20 NEW CITY | Partially Verified Unverified Unverified Partially Verified Unverified Partially Verified Partially Verified Unverified | |
| 20-09-325-012-0000 20-16-221-041-0000 20-15-117-019-0000 20-15-117-019-0000 20-16-102-057-0000 20-08-401-036-0000 20-08-401-036-0000 20-08-407-018-0000 20-08-407-018-0000 20-08-403-017-0000 20-08-403-017-0000 20-08-403-017-0000 20-08-403-027-0000 20-08-403-027-0000 20-08-403-027-0000 20-08-403-027-0000 20-08-403-027-0000 20-16-221-005-0000 20-08-428-041-0000 20-08-428-041-0000 20-08-428-041-0000 | 614 W S4TH PL 5834 S 5TATE ST 601 E 61ST ST 5720 S CALUMET AVE 5530 S LOWE AVE 5132 S ABERDEEN ST 5035 S ABERDEEN ST 5041 S LOW ST 5741 S LA SALLE ST 5116 S BISHOP ST 5129 S CARPENTER ST 6330 S LANGLEY AVE 5204 S ABERDEEN ST 834 W S1ST PL 5759 S PERRY AVE 5747 S LAFAYETTE AVE 5222 S EMERALD AVE 5406 S HALSTED ST 1536 W 51ST ST | Owned by City | RS-3 C1-2 B2-1 RM-5 RS-3 RS-3 RS-3 RS-3 RS-3 RS-3 RS-3 RS-3 | 20 NEW CITY 20 WASHINGTON PARK 20 WOODLAWN 20 WASHINGTON PARK 20 ENGLEWOOD 20 NEW CITY 20 WOODLAWN 20 NEW CITY 20 NEW CITY 20 WASHINGTON PARK 20 WASHINGTON PARK 20 NEW CITY | Partially Verified Unverified | |
| 20-09-325-012-0000 20-16-221-041-0000 20-15-117-019-0000 20-15-117-019-0000 20-16-102-057-0000 20-08-401-036-0000 20-08-216-014-0000 20-08-216-014-0000 20-08-302-007-0000 20-08-302-027-0000 20-08-403-017-0000 20-08-403-017-0000 20-08-403-027-0000 20-16-220-011-0000 20-16-220-011-0000 20-16-221-005-0000 20-08-428-041-0000 20-08-428-041-0000 20-08-428-041-0000 20-08-428-041-0000 20-08-124-046-0000 20-08-000-030-0000 | 614 W S4TH PL 5834 S STATE ST 601 E 61ST ST 5720 S CALUMET AVE 5530 S LOWE AVE 5132 S ABERDEEN ST 5035 S ABERDEEN ST 5035 S ABERDEEN ST 5741 S LA SALLE ST 5116 S BISHOP ST 5129 S CARPENTER ST 6330 S LANGLEY AVE 5204 S ABERDEEN ST 834 W 51ST PL 5759 S PERRY AVE 5747 S LAFAYETTE AVE 5262 S EMERALD AVE 5406 S HALSTED ST 5136 W 51ST ST 5152 S MAY ST | Owned by City | RS-3 C1-2 B2-1 RM-5 RS-3 RS-3 RS-3 RS-3 RS-3 RS-3 RS-3 RS-3 | 20 NEW CITY 20 WASHINGTON PARK 20 WOODLAWN 20 WASHINGTON PARK 20 ENGLEWOOD 20 NEW CITY 20 WOODLAWN 20 NEW CITY | Partially Verified Unverified Unverified Partially Verified Unverified | |
| 20-09-325-012-0000 20-16-221-041-0000 20-15-117-010-0000 20-15-117-019-0000 20-15-117-019-0000 20-08-401-036-0000 20-08-216-014-0000 20-08-216-014-0000 20-08-302-027-0000 20-08-302-027-0000 20-08-403-017-0000 20-08-409-025-0000 20-08-409-025-0000 20-16-221-005-0000 20-16-221-005-0000 20-08-28-041-0000 20-08-124-046-0000 20-08-124-046-0000 20-08-124-046-0000 20-08-109-0000 | 614 W S4TH PL 5834 S STATE ST 601 E 61ST ST 5720 S CALUMET AVE 5530 S LOWE AVE 5132 S ABERDEEN ST 5035 S ABERDEEN ST 5741 S LA SALLE ST 5116 S BISHOP ST 5129 S CARPENTER ST 6330 S LANGLEY AVE 5204 S ABERDEEN ST 834 W S1ST PL 5759 S PERRY AVE 5747 S LAFAVETTE AVE 5222 S EMERALD AVE 5406 S HALSTED ST 1536 W 51ST ST 1536 W 51ST ST 1532 S MAY ST 4721 S ELIZABETH ST | Owned by City | RS-3 C1-2 B2-1 RM-5 RS-3 RS-3 RS-3 RS-3 RS-3 RT-4 RS-3 RS-3 RS-3 RS-3 RS-3 RS-3 RS-3 RS-3 | 20 NEW CITY 20 WASHINGTON PARK 20 WOODLAWN 20 WASHINGTON PARK 20 ENGLEWOOD 20 NEW CITY 20 WOODLAWN 20 NEW CITY 20 NEW CITY 20 WASHINGTON PARK 20 WASHINGTON PARK 20 WASHINGTON PARK 20 NEW CITY | Partially Verified Unverified Partially Verified Partially V | |
| 20-09-325-012-0000 20-16-221-041-0000 20-15-117-019-0000 20-15-117-019-0000 20-16-102-057-0000 20-08-401-036-0000 20-08-401-018-0000 20-08-407-018-0000 20-08-407-018-0000 20-08-403-017-0000 20-08-403-017-0000 20-08-403-017-0000 20-08-405-027-0000 20-08-405-027-0000 20-08-405-027-0000 20-08-408-027-0000 20-08-408-028-0000 20-08-409-028-0000 20-08-409-017-0000 20-08-409-017-0000 20-08-409-017-0000 20-08-409-017-0000 20-08-124-046-0000 20-08-400-039-00000 20-08-112-008-00000 20-08-117-0008-00000 | 614 W S4TH PL 5834 S 5TATE ST 601 E 61ST ST 5720 S CALUMET AVE 5530 S LOWE AVE 5132 S ABERDEEN ST 5035 S ABERDEEN ST 5035 S ABERDEEN ST 5741 S LA SALLE ST 5116 S BISHOP ST 5129 S CARPENTER ST 6330 S LANGLEY AVE 5204 S ABERDEEN ST 834 W 51ST PL 5759 S PERRY AVE 5747 S LAFAYETTE AVE 5222 S EMERALD AVE 5406 S HALSTED ST 1536 W 51ST ST 5152 S MAY ST 4721 S ELIZABETH ST 5015 S HALSTED ST | Owned by City | RS-3 C1-2 B2-1 RM-5 RS-3 RS-3 RS-3 RS-3 RS-3 RS-3 RS-3 RS-3 | 20 NEW CITY 20 WASHINGTON PARK 20 WOODLAWN 20 WASHINGTON PARK 20 ENGLEWOOD 20 NEW CITY 20 WOODLAWN 20 NEW CITY 20 NEW CITY 20 NEW CITY 20 NEW CITY 20 WASHINGTON PARK 20 WASHINGTON PARK 20 NEW CITY | Partially Verified Unverified Unverified | |
| 20-09-325-012-0000 20-16-221-041-0000 20-15-117-010-0000 20-15-117-019-0000 20-15-117-019-0000 20-08-401-036-0000 20-08-216-014-0000 20-08-216-014-0000 20-08-302-027-0000 20-08-302-027-0000 20-08-403-017-0000 20-08-409-025-0000 20-08-409-025-0000 20-16-221-005-0000 20-16-221-005-0000 20-08-28-041-0000 20-08-124-046-0000 20-08-124-046-0000 20-08-124-046-0000 20-08-109-0000 | 614 W S4TH PL 5834 S STATE ST 601 E 61ST ST 5720 S CALUMET AVE 5530 S LOWE AVE 5132 S ABERDEEN ST 5035 S ABERDEEN ST 5741 S LA SALLE ST 5116 S BISHOP ST 5129 S CARPENTER ST 6330 S LANGLEY AVE 5204 S ABERDEEN ST 834 W S1ST PL 5759 S PERRY AVE 5747 S LAFAVETTE AVE 5222 S EMERALD AVE 5406 S HALSTED ST 1536 W 51ST ST 1536 W 51ST ST 1532 S MAY ST 4721 S ELIZABETH ST | Owned by City | RS-3 C1-2 B2-1 RM-5 RS-3 RS-3 RS-3 RS-3 RS-3 RT-4 RS-3 RS-3 RS-3 RS-3 RS-3 RS-3 RS-3 RS-3 | 20 NEW CITY 20 WASHINGTON PARK 20 WOODLAWN 20 WASHINGTON PARK 20 ENGLEWOOD 20 NEW CITY 20 WOODLAWN 20 NEW CITY 20 NEW CITY 20 WASHINGTON PARK 20 WASHINGTON PARK 20 WASHINGTON PARK 20 NEW CITY | Partially Verified Unverified Partially Verified Partially V | |
| 20-09-325-012-0000 20-16-221-041-0000 20-15-117-019-0000 20-15-117-019-0000 20-16-102-057-0000 20-08-401-036-0000 20-08-216-014-0000 20-08-216-014-0000 20-08-302-027-0000 20-08-302-027-0000 20-08-409-025-0000 20-08-409-025-0000 20-08-409-025-0000 20-16-220-011-0000 20-16-220-011-0000 20-16-220-01000 20-08-409-025-0000 20-08-409-025-0000 20-08-409-025-0000 20-08-409-025-0000 20-08-409-025-0000 20-08-409-025-0000 20-08-409-025-0000 20-08-409-035-0000 20-08-409-035-0000 20-08-107-017-0000 20-08-107-017-0000 20-09-309-046-0000 20-09-309-046-0000 | 614 W S4TH PL 5834 S STATE ST 601 E 61ST ST 5720 S CALUMET AVE 5530 S LOWE AVE 5132 S ABERDEEN ST 5035 S ABERDEEN ST 5035 S ABERDEEN ST 5741 S LA SALLE ST 5116 S RISHOP ST 5129 S CARPENTER ST 6330 S LANGLEY AVE 5204 S ABERDEEN ST 834 W S1ST ST 1759 S PERRY AVE 5747 S LAFAVETTE AVE 5222 S EMBRALD AVE 5406 S HALSTED ST 1536 W 51ST ST 15125 S AMAY ST 4721 S ELIZABETH ST 5015 S HALSTED ST 5256 S UNION AVE | Owned by City | RS-3 C1-2 B2-1 RM-5 RS-3 RS-3 RS-3 RS-3 RS-3 RS-3 RS-3 RS-3 | 20 NEW CITY 20 WASHINGTON PARK 20 WOODLAWN 20 WASHINGTON PARK 20 ENGLEWOOD 20 NEW CITY 20 NEW CITY 20 NEW CITY 20 NEW CITY 20 ENGLEWOOD 20 NEW CITY 20 WOODLAWN 20 NEW CITY 20 WOODLAWN 20 NEW CITY 20 WASHINGTON PARK 20 WASHINGTON PARK 20 WASHINGTON PARK 20 NEW CITY | Partially Verified Unverified Unverified Partially Verified Unverified Partially Verified Unverified Partially Verified Partially Verified | |
| 20-09-325-012-0000 20-16-221-041-0000 20-15-117-019-0000 20-15-117-019-0000 20-16-102-057-0000 20-08-401-036-0000 20-08-216-014-0000 20-08-216-014-0000 20-08-302-027-0000 20-08-302-027-0000 20-08-409-025-0000 20-08-409-025-0000 20-16-220-010-0000 20-16-221-005-0000 20-16-221-005-0000 20-08-408-0000 20-08-408-0000 20-08-107-017-0000 20-08-107-017-0000 20-08-107-017-0000 20-09-308-0000 20-08-107-017-0000 20-09-308-0000 20-09-312-005-0000 20-09-312-005-0000 20-09-312-015-119-0000 20-09-312-015-119-0000 20-09-316-0000 20-15-316-003-0000 20-08-408-0000 20-15-316-003-0000 20-08-60-0010000 20-08-60-0010000 | 614 W S4TH PL 5834 S STATE ST 601 E 61ST ST 5720 S CALUMET AVE 5530 S LOWE AVE 5132 S ABERDEEN ST 5035 S ABERDEEN ST 5035 S ABERDEEN ST 5041 S LA SALLE ST 5116 S RISHOP ST 5116 S RISHOP ST 5129 S CARPENTER ST 6330 S LANGLEY AVE 5204 S ABERDEEN ST 834 W S1ST ST 125 S PERRY AVE 5747 S LAFAYETTE AVE 5222 S EMBRALD AVE 5406 S HALSTED ST 1536 W 51ST ST 5152 S MAY ST 4721 S EUZABETH ST 5015 S HALSTED ST 5256 S UNION AVE 23 E 59TH ST 313 E 61ST ST 313 E 61ST ST 313 E 61ST ST | Owned by City | RS-3 C1-2 B2-1 RM-5 RS-3 RS-3 RS-3 RS-3 RS-3 RS-3 RS-3 RS-3 | 20 NEW CITY 20 WASHINGTON PARK 20 WOODLAWN 20 WASHINGTON PARK 20 ENGLEWOOD 20 NEW CITY 20 WOODLAWN 20 NEW CITY 20 WOODLAWN 20 NEW CITY 20 WASHINGTON PARK 20 WASHINGTON PARK 20 WASHINGTON PARK 20 NEW CITY 20 NEM | Partially Verified Unverified Unverified Partially Verified Unverified Partially Verified Unverified | |
| 20-09-325-012-0000 20-16-221-041-0000 20-15-117-010-0000 20-15-117-019-0000 20-16-102-057-0000 20-08-401-036-0000 20-08-216-014-0000 20-08-302-027-0000 20-08-302-027-0000 20-08-403-017-0000 20-08-409-025-0000 20-08-409-025-0000 20-08-409-025-0000 20-16-221-005-0000 20-16-221-005-0000 20-08-124-046-0000 20-08-124-046-0000 20-08-121-008-0000 20-09-112-008-0000 20-09-112-008-0000 20-09-113-008-0000 20-15-116-003-0000 20-15-316-003-0000 20-08-405-027-0000 | 614 W S4TH PL 5834 S 5TATE 5T 601 E 61ST ST 5720 S CALUMET AVE 5530 S LOWE AVE 5132 S ABENDEEN ST 5035 S ABENDEEN ST 5035 S ABENDEEN ST 5741 S LA SALLE ST 5116 S BISHOP ST 5129 S CARPENTER ST 6330 S LANGLEY AVE 5204 S ABENDEEN ST 834 W 51ST PL 5759 S PERRY AVE 5747 S LAFAYETTE AVE 5222 S EMERALD AVE 5406 S HALSTED ST 1536 W 51ST ST 5152 S MAY ST 4721 S ELIZABETH ST 5015 S HALSTED ST 5256 S UNION AVE 236 E 59TH ST 313 E 61ST ST 5133 S CARPENTER ST | Owned by City | RS-3 C1-2 B2-1 RM-5 RS-3 RS-3 RS-3 RS-3 RS-3 RS-3 RS-3 RS-3 | 20 NEW CITY 20 WASHINGTON PARK 20 WOODLAWN 20 WASHINGTON PARK 20 ENGLEWOOD 20 NEW CITY 20 WASHINGTON PARK 20 WASHINGTON PARK 20 WASHINGTON PARK 20 WASHINGTON PARK 20 NEW CITY | Partially Verified Unverified Unv | |
| 20-09-325-012-0000 20-16-221-041-0000 20-15-117-019-0000 20-15-117-019-0000 20-16-102-057-0000 20-08-401-036-0000 20-08-401-036-0000 20-08-407-018-0000 20-08-407-018-0000 20-08-403-017-0000 20-08-403-017-0000 20-08-403-017-0000 20-08-405-027-0000 20-08-405-027-0000 20-08-405-027-0000 20-08-405-007-0000 20-08-405-007-0000 20-08-121-008-0000 20-08-121-008-0000 20-08-121-008-0000 20-08-121-008-0000 20-08-121-008-0000 20-08-131-008-0000 20-08-131-008-0000 20-08-131-008-0000 20-08-131-008-0000 20-15-316-003-0000 20-08-405-011-00000 20-08-405-011-00000 20-08-405-011-00000 20-08-405-011-00000 20-08-405-011-00000 20-08-405-011-00000 20-08-405-011-00000 20-08-405-011-00000 20-08-405-011-00000 20-08-405-011-00000 20-08-405-011-00000 20-08-405-011-00000 20-08-405-011-00000 20-08-405-011-00000 20-08-405-011-00000 | 614 W S4TH PL 5834 S 5TATE ST 601 E 61ST ST 5720 S CALUMET AVE 5530 S LOWE AVE 5132 S ABENDEEN ST 5035 S ABENDEEN ST 5035 S ABENDEEN ST 5741 S LA SALLE ST 5116 S BISHOP ST 5129 S CARPENTER ST 6330 S LANGLEY AVE 5204 S ABENDEEN ST 834 W 51ST PL 5759 S PERRY AVE 5747 S LAFAYETTE AVE 5222 E EMERALD AVE 5406 S HALSTED ST 1536 W 51ST ST 5152 S MAY ST 15152 S MAY ST 5152 S MAY ST 5153 S LA SALE ST 5131 E 61ST ST 5333 W 51ST ST 5132 E 59TH ST 5133 E 61ST ST 5133 C ARPENTER ST 5133 S CARPENTER ST 5133 S CARPENTER ST 5133 S CARPENTER ST 5135 S CARPENTER ST 5743 S LA SALLE ST | Owned by City | RS-3 C1-2 B2-1 RM-5 RS-3 RS-3 RS-3 RS-3 RS-3 RS-3 RS-3 RS-3 | 20 NEW CITY 20 WASHINGTON PARK 20 WOODLAWN 20 WASHINGTON PARK 20 ENGLEWOOD 20 NEW CITY 20 WOODLAWN 20 NEW CITY 20 WASHINGTON PARK 20 WASHINGTON PARK 20 WASHINGTON PARK 20 WASHINGTON PARK 20 NEW CITY | Partially Verified Unverified | |
| 20-09-325-012-0000 20-16-221-041-0000 20-15-117-019-0000 20-15-117-019-0000 20-16-102-057-0000 20-08-401-036-0000 20-08-216-014-0000 20-08-216-014-0000 20-08-302-027-0000 20-08-302-027-0000 20-08-409-017-0000 20-08-409-025-0000 20-08-409-025-0000 20-16-221-005-0000 20-16-221-005-0000 20-08-409-030-0000 20-08-124-046-0000 20-08-107-017-0000 20-08-107-017-0000 20-08-107-017-0000 20-09-308-0000 20-08-107-017-0000 20-09-308-0000 20-08-107-017-0000 20-09-308-0000 20-08-408-0000 20-08-408-0000 20-08-408-0000 20-15-119-038-0000 20-08-408-0000 20-08-408-0000 20-08-408-0000 20-08-408-0000 20-08-408-0000 20-08-408-0000 20-08-408-0011-0000 20-08-408-0011-0000 20-08-408-0011-0000 20-08-408-0011-0000 20-16-219-003-0000 20-16-119-003-0000 20-16-119-003-0000 20-16-119-003-0000 | 614 W S4TH PL 5834 S STATE ST 601 E 61ST ST 5720 S CALUMET AVE 5530 S LOWE AVE 5132 S ABERDEEN ST 5035 S ABERDEEN ST 5035 S ABERDEEN ST 5741 S LA SALLE ST 5116 S RISHOP ST 5129 S CARPENTER ST 516 S RISHOP ST 5129 S CARPENTER ST 6330 S LANGLEY AVE 5204 S ABERDEEN ST 834 W 51ST PL 5759 S PERRY AVE 5747 S LAFAVETTE AVE 5222 S EMBRALD AVE 5406 S HALSTED ST 1536 W 51ST ST 5152 S MAY ST 4721 S ELIZABETH ST 5015 S HALSTED ST 5256 S UNION AVE 23 E 59TH ST 5133 C CARPENTER ST 5133 S CARPENTER ST 5743 S LA SALLE ST 5743 S LA SALLE ST 5741 S WABASH AVE | Owned by City | RS-3 C1-2 B2-1 RM-5 RS-3 RS-3 RS-3 RS-3 RS-3 RS-3 RS-3 RS-3 | 20 NEW CITY 20 WASHINGTON PARK 20 WOODLAWN 20 WASHINGTON PARK 20 ENGLEWOOD 20 NEW CITY 20 WOODLAWN 20 NEW CITY 20 WOODLAWN 20 NEW CITY 20 WASHINGTON PARK 20 WASHINGTON PARK 20 WASHINGTON PARK 20 NEW CITY 20 NEW | Partially Verified Unverified Unverified Partially Verified Unverified Partially Verified Unverified | |
| 20-09-325-012-0000 20-16-221-041-0000 20-15-117-019-0000 20-15-117-019-0000 20-16-102-057-0000 20-08-401-036-0000 20-08-216-014-0000 20-08-216-014-0000 20-08-302-027-0000 20-08-302-027-0000 20-08-409-025-0000 20-08-409-025-0000 20-08-409-025-0000 20-16-221-005-0000 20-16-221-005-0000 20-08-124-046-0000 20-08-124-046-0000 20-08-119-038-0000 20-08-119-038-0000 20-08-119-038-0000 20-08-119-038-0000 20-08-119-038-0000 20-15-119-038-0000 20-15-119-038-0000 20-16-219-00000 20-08-403-027-0000 20-16-219-003-00000 20-08-403-027-0000 20-16-219-003-00000 20-16-219-003-00000 20-16-219-003-00000 20-16-219-003-00000 20-16-219-003-00000 20-16-219-003-00000 20-16-219-003-00000 20-16-219-003-00000 20-16-219-003-00000 20-16-219-003-00000 20-16-311-00000000 20-16-311-000000000 | 614 W S4TH PL 5834 S 5TATE ST 601 E 61ST ST 5720 S CALUMET AVE 5530 S LOWE AVE 5132 S ABENDEN ST 5035 S ABENDEN ST 5741 S LA SALLE ST 5116 S BISHOP ST 5129 S CARPENTER ST 6330 S LANGLEY AVE 5204 S ABENDEN ST 834 W 51ST PL 5759 S PERRY AVE 5747 S LAFAYETTE AVE 5222 S EMERALD AVE 5406 S HALSTED ST 1536 W 51ST ST 5152 S MAY ST 4721 S ELIZABETH ST 5015 S HALSTED ST 5152 S MAY ST 4721 S ELIZABETH ST 5015 S HALSTED ST 5136 S CARPENTER ST 5733 S CARPENTER ST 5733 S LA SALLE ST 5733 S LA SHOPD ST | Owned by City | RS-3 C1-2 B2-1 RM-5 RS-3 RS-3 RS-3 RS-3 RS-3 RS-3 RS-3 RS-3 | 20 NEW CITY 20 WASHINGTON PARK 20 WOODLAWN 20 WASHINGTON PARK 20 ENGLEWOOD 20 NEW CITY 20 | Partially Verified Unverified Unverified Partially Verified Unverified Partially Verified Unverified | |
| 20-09-325-012-0000 20-16-221-041-0000 20-15-117-019-0000 20-15-117-019-0000 20-16-102-057-0000 20-08-401-036-0000 20-08-401-036-0000 20-08-407-018-0000 20-08-407-018-0000 20-08-403-017-0000 20-08-403-017-0000 20-08-403-017-0000 20-08-403-017-0000 20-08-403-017-0000 20-08-403-027-0000 20-08-403-027-0000 20-08-403-017-0000 20-08-124-046-0000 20-08-124-046-0000 20-08-124-046-0000 20-08-124-046-0000 20-08-103-0000 20-08-103-0000 20-08-103-0000 20-08-103-0000 20-15-316-003-0000 20-08-405-011-0000 20-08-405-011-0000 20-08-405-011-0000 20-08-405-011-0000 20-08-405-011-0000 20-08-405-011-0000 20-16-219-003-0000 20-15-114-006-0000 20-15-114-006-0000 20-15-114-006-0000 20-15-110-0010000 20-08-311-002-0000 | 614 W S4TH PL 5834 S 5TATE ST 601 E 61ST ST 5720 S CALUMET AVE 5530 S LOWE AVE 5132 S ABENDEEN ST 5035 S ABENDEEN ST 5035 S ABENDEEN ST 5741 S LA SALLE ST 5116 S BISHOP ST 5129 S CARPENTER ST 6330 S LANGLEY AVE 5204 S ABENDEEN ST 834 W S1ST PL 5759 S PERRY AVE 5747 S LAFAYETTE AVE 5222 E EMERALD AVE 5406 S HALSTED ST 1536 W 51ST ST 1536 W 51ST ST 5152 S MAY ST 4721 S ELIZABETH ST 5015 S HALSTED ST 5256 S UNION AVE 232 E 59TH ST 313 E 61ST ST 313 E 61ST ST 5133 S CARPENTER ST 5743 S LA SALLE ST 5743 S WABASH AVE 5203 S BISHOP ST 223 E 5STH PL | Owned by City | RS-3 C1-2 B2-1 RM-5 RS-3 RS-3 RS-3 RS-3 RS-3 RS-3 RS-3 RS-3 | 20 NEW CITY 20 WASHINGTON PARK 20 WOODLAWN 20 WASHINGTON PARK 20 ENGLEWOOD 20 NEW CITY 20 WASHINGTON PARK 20 WASHINGTON PARK 20 WASHINGTON PARK 20 WASHINGTON PARK 20 NEW CITY 20 REM CITY 20 REM CITY 20 NEW CITY | Partially Verified Unverified Unverified Partially Verified Unverified Partially Verified Unverified | |
| 20-09-325-012-0000 20-16-221-041-0000 20-15-117-019-0000 20-15-117-019-0000 20-16-102-057-0000 20-08-401-036-0000 20-08-216-014-0000 20-08-216-014-0000 20-08-302-027-0000 20-08-302-027-0000 20-08-403-017-0000 20-08-403-027-0000 20-16-221-005-0000 20-16-221-005-0000 20-16-221-005-0000 20-08-405-038-0405-03000 20-08-405-030-03000 20-08-107-017-0000 20-08-107-017-0000 20-08-107-017-0000 20-08-107-017-0000 20-08-408-0000 20-08-408-0000 20-08-408-0000 20-08-408-0000 20-08-408-0000 20-08-408-0000 20-15-119-038-0000 20-08-403-0000 20-08-403-0000 20-15-119-038-0000 20-08-403-0000 20-08-403-0000 20-08-403-0000 20-08-403-0000 20-08-311-00000 20-08-311-00000 20-08-311-00000 20-08-311-00000 20-08-311-000000 20-08-311-00000 20-08-311-000000 20-08-311-000000 20-08-311-000000 20-08-311-0000000 20-08-311-0000000 | 614 W S4TH PL 5834 S STATE ST 601 E 61ST ST 5720 S CALUMET AVE 5530 S LOWE AVE 5132 S ABERDEEN ST 5035 S ABERDEEN ST 5035 S ABERDEEN ST 5741 S LA SALLE ST 5116 S RISHOP ST 5129 S CARPENTER ST 516 S RISHOP ST 5129 S CARPENTER ST 6330 S LANGLEY AVE 5204 S ABERDEEN ST 834 W 51ST PL 5759 S PERRY AVE 5747 S LAFAVETTE AVE 5222 S EMBERALD AVE 5406 S HALSTED ST 1536 W 51ST ST 5152 S MAY ST 4721 S ELIZABETH ST 5015 S HALSTED ST 5256 S UNION AVE 23 E 59TH ST 5133 S CARPENTER ST 5743 S LA SALLE ST 5743 S LA SALLE ST 5743 S WABASH AVE 5203 S RISHOP ST 5223 E STH PL 853 W 51ST PL | Owned by City | RS-3 C1-2 B2-1 RM-5 RS-3 RS-3 RS-3 RS-3 RS-3 RS-3 RS-3 RS-3 | 20 NEW CITY 20 WASHINGTON PARK 20 WOODLAWN 20 WASHINGTON PARK 20 ENGLEWOOD 20 NEW CITY 20 WOODLAWN 20 NEW CITY 20 WASHINGTON PARK 20 WASHINGTON PARK 20 WASHINGTON PARK 20 WEW CITY 20 NEW CITY 20 WASHINGTON PARK 20 NEW CITY | Partially Verified Unverified Unverified Partially Verified Unverified Partially Verified Unverified | |
| 20-09-325-012-0000 20-16-221-041-0000 20-15-117-019-0000 20-15-117-019-0000 20-16-102-057-0000 20-08-401-036-0000 20-08-401-036-0000 20-08-407-018-0000 20-08-407-018-0000 20-08-403-017-0000 20-08-403-017-0000 20-08-403-017-0000 20-08-403-017-0000 20-08-403-017-0000 20-08-403-027-0000 20-08-403-027-0000 20-08-403-017-0000 20-08-124-046-0000 20-08-124-046-0000 20-08-124-046-0000 20-08-124-046-0000 20-08-103-0000 20-08-103-0000 20-08-103-0000 20-08-103-0000 20-15-316-003-0000 20-08-405-011-0000 20-08-405-011-0000 20-08-405-011-0000 20-08-405-011-0000 20-08-405-011-0000 20-08-405-011-0000 20-16-219-003-0000 20-15-114-006-0000 20-15-114-006-0000 20-15-114-006-0000 20-15-110-0010000 20-08-311-002-0000 | 614 W S4TH PL 5834 S 5TATE ST 601 E 61ST ST 5720 S CALUMET AVE 5530 S LOWE AVE 5132 S ABENDEEN ST 5035 S ABENDEEN ST 5035 S ABENDEEN ST 5741 S LA SALLE ST 5116 S BISHOP ST 5129 S CARPENTER ST 6330 S LANGLEY AVE 5204 S ABENDEEN ST 834 W S1ST PL 5759 S PERRY AVE 5747 S LAFAYETTE AVE 5222 E EMERALD AVE 5406 S HALSTED ST 1536 W 51ST ST 1536 W 51ST ST 5152 S MAY ST 4721 S ELIZABETH ST 5015 S HALSTED ST 5256 S UNION AVE 232 E 59TH ST 313 E 61ST ST 313 E 61ST ST 5133 S CARPENTER ST 5743 S LA SALLE ST 5743 S WABASH AVE 5203 S BISHOP ST 223 E 5STH PL | Owned by City | RS-3 C1-2 B2-1 RM-5 RS-3 RS-3 RS-3 RS-3 RS-3 RS-3 RS-3 RS-3 | 20 NEW CITY 20 WASHINGTON PARK 20 WOODLAWN 20 WASHINGTON PARK 20 ENGLEWOOD 20 NEW CITY 20 WASHINGTON PARK 20 WASHINGTON PARK 20 WASHINGTON PARK 20 WASHINGTON PARK 20 NEW CITY 20 REM CITY 20 REM CITY 20 NEW CITY | Partially Verified Unverified Unverified Partially Verified Unverified Partially Verified Unverified | |
| 20-09-325-012-0000 20-16-221-041-0000 20-15-117-019-0000 20-15-117-019-0000 20-15-117-019-0000 20-16-102-057-0000 20-08-401-036-0000 20-08-216-014-0000 20-08-302-027-0000 20-08-302-027-0000 20-08-409-025-0000 20-08-409-025-0000 20-08-409-025-0000 20-08-409-025-0000 20-08-409-025-0000 20-08-409-025-0000 20-08-124-046-0000 20-08-124-046-0000 20-08-124-046-0000 20-09-309-046-0000 20-09-309-046-0000 20-15-119-038-0000 20-08-405-027-0000 20-15-119-038-0000 20-08-1316-003-0000 20-15-116-003-0000 20-15-116-003-0000 20-15-116-003-0000 20-15-116-003-0000 20-15-116-003-0000 20-15-116-003-0000 20-15-116-003-0000 20-15-116-003-0000 20-15-116-003-0000 20-15-116-003-0000 20-15-116-003-0000 20-15-116-003-0000 20-15-105-010-0000 20-15-105-010-0000 20-16-219-003-0000 20-16-219-003-0000 20-16-219-003-0000 | 614 W S4TH PL 5834 S 5TATE 5T 601 E 61ST ST 5720 S CALUMET AVE 5530 S LOWE AVE 5132 S ABENDEN ST 5035 S ABENDEN ST 5741 S LA SALLE ST 5116 S BISHOP ST 5129 S CARPENTER ST 6330 S LANGLEY AVE 5204 S ABENDEN ST 834 W 51ST PL 5759 S PERRY AVE 5747 S LAFAYETTE AVE 5222 S EMERALD AVE 5406 S HALSTED ST 1536 W 51ST ST 1536 W 51ST ST 5152 S MAY ST 4721 S ELIZABETH ST 5015 S HALSTED ST 5256 S UNION AVE 232 E 59TH ST 313 E 61ST ST 5133 C CARPENTER ST 5743 S LA SALLE ST 5743 S LA SALLE ST 5743 S LA SALLE ST 5733 S LA SALLE ST 5733 S LA SALLE ST 5735 S LA SHOP ST 5228 E 5STH PL 5853 W 51ST PL 5757 S LA SALLE ST | Owned by City | RS-3 C1-2 B2-1 RM-5 RS-3 RS-3 RS-3 RS-3 RS-3 RS-3 RS-3 RS-3 | 20 NEW CITY 20 WASHINGTON PARK 20 WOODLAWN 20 WASHINGTON PARK 20 ENGLEWOOD 20 NEW CITY 20 WASHINGTON PARK 20 WASHINGTON PARK 20 WASHINGTON PARK 20 WASHINGTON PARK 20 NEW CITY 20 REW CITY 20 NEW CITY | Partially Verified Unverified Unverified Partially Verified Unverified Partially Verified Unverified | |
| 20-09-325-012-0000 20-16-221-041-0000 20-15-117-019-0000 20-15-117-019-0000 20-16-102-057-0000 20-08-401-036-0000 20-08-216-014-0000 20-08-216-014-0000 20-08-302-027-0000 20-08-302-027-0000 20-08-302-027-0000 20-08-409-025-0000 20-08-409-025-0000 20-16-220-011-0000 20-16-220-011-0000 20-16-220-011-0000 20-08-405-027-0000 20-08-405-027-0000 20-08-405-0000 20-08-405-0000 20-08-405-0000 20-08-405-0000 20-08-405-0000 20-08-405-0000 20-08-405-0000 20-08-405-0000 20-08-405-0000 20-08-405-0000 20-08-405-0000 20-08-405-0000 20-08-405-0000 20-08-405-0000 20-08-405-0000 20-08-405-0000 20-08-405-0000 20-08-405-0000 20-08-407-002-0000 20-08-407-002-0000 20-08-407-002-0000 20-08-407-002-0000 20-08-407-002-0000 20-08-407-002-0000 20-08-407-002-0000 20-08-407-002-0000 20-08-407-002-0000 20-08-407-002-0000 20-08-407-002-0000 | 614 W 54TH PL 5834 S 5TATE ST 601 E 61ST ST 5720 S CALUMET AVE 5530 S LOWE AVE 5132 S ABERDEEN ST 5035 S ABERDEEN ST 5035 S ABERDEEN ST 5741 S LA SALLE ST 5116 S BISHOP ST 5129 S CARPENTER ST 6330 S LANGLEY AVE 5204 S ABERDEEN ST 834 W 51ST PL 5759 S PERRY AVE 524 S ABERDEEN ST 834 W 51ST PL 5759 S PERRY AVE 5747 S LAFAVETTE AVE 5222 S EMERALD AVE 5406 S HALSTED ST 1536 W 51ST ST 15136 W 51ST ST 5153 S CARPENTER ST 5256 S UNION AVE 23 E 59TH ST 313 E 61ST ST 833 W 51ST ST 5133 S CARPENTER ST 5713 S WABASH AVE 5203 S BISHOP ST 5223 E STH PL 853 W 51ST T 19 853 W 51ST T 5133 S CARPENTER ST 5733 S WABASH AVE 5203 S BISHOP ST 5223 E STH PL 853 W 51ST PL 8557 S LA SALLE ST 57575 S LA SALLE ST | Owned by City | RS-3 C1-2 B2-1 RM-5 RS-3 RS-3 RS-3 RS-3 RS-3 RS-3 RS-3 RS-3 | 20 NEW CITY 20 WASHINGTON PARK 20 WOODLAWN 20 WASHINGTON PARK 20 ENGLEWOOD 20 NEW CITY 20 WASHINGTON PARK 20 WASHINGTON PARK 20 WASHINGTON PARK 20 NEW CITY 20 NEW | Partially Verified Unverified Unverified Partially Verified Unverified | |
| 20-09-325-012-0000 20-16-221-041-0000 20-15-117-019-0000 20-15-117-019-0000 20-16-102-057-0000 20-08-401-036-0000 20-08-216-014-0000 20-08-216-014-0000 20-08-302-027-0000 20-08-302-027-0000 20-08-302-027-0000 20-08-409-025-0000 20-08-409-025-0000 20-16-220-011-0000 20-16-220-011-0000 20-16-220-011-0000 20-08-405-027-0000 20-08-405-027-0000 20-08-405-0000 20-08-405-0000 20-08-107-017-0000 20-08-107-017-0000 20-08-405-0000 20-08-405-0000 20-08-405-0000 20-08-405-011-0000 20-08-405-011-0000 20-08-405-011-0000 20-08-405-011-0000 20-08-405-011-0000 20-08-405-011-0000 20-08-405-011-0000 20-08-405-011-0000 20-08-405-011-0000 20-08-405-011-0000 20-08-405-011-0000 20-08-405-011-0000 20-08-405-011-0000 20-08-405-011-0000 20-08-405-010-0000 20-16-219-008-0000 20-16-219-008-0000 20-16-219-008-0000 20-08-409-031-0000 20-08-409-031-0000 20-08-409-031-0000 20-08-409-031-0000 20-08-420-026-0000 20-08-409-031-0000 20-08-420-026-0000 20-08-309-016-0000 | 614 W S4TH PL 5834 S STATE ST 601 E 61ST ST 5720 S CALUMET AVE 5530 S LOWE AVE 5132 S ABERDEEN ST 5035 S ABERDEEN ST 5035 S ABERDEEN ST 554 W S2ND ST 5741 S LA SALLE ST 5116 S RISHOP ST 5129 S CARPENTER ST 6330 S LANGLEY AVE 5204 S ABERDEEN ST 834 W S1ST PL 5759 S PERRY AVE 5747 S LAFAVETTE AVE 5222 S EMBRALD AVE 5406 S HALSTED ST 1536 W 51ST ST 15136 W 51ST ST 5153 S WAST 4721 S ELIZABETH ST 5015 S HALSTED ST 1536 S UNION AVE 23 E 5971H ST 313 E 61ST ST 833 W 51ST ST 5133 S CARPENTER ST 5743 S LA SALLE ST 5713 S WABASH AVE 5203 S BISHOP ST 223 E STSTH PL 853 W 51ST PL 5757 S LA SALLE ST 5757 S LA SALLE ST 5220 S ABERDEEN ST 834 W S3RD PL 10 W 597H ST 5200 S EMBRAD AVE | Owned by City | RS-3 C1-2 B2-1 RM-5 RS-3 RS-3 RS-3 RS-3 RS-3 RS-3 RS-3 RS-3 | 20 NEW CITY 20 WASHINGTON PARK 20 WOODLAWN 20 WASHINGTON PARK 20 ENGLEWOOD 20 NEW CITY 20 WOODLAWN 20 NEW CITY 20 WOODLAWN 20 NEW CITY 20 WOODLAWN 20 NEW CITY 20 WASHINGTON PARK 20 WASHINGTON PARK 20 WASHINGTON PARK 20 NEW CITY 20 ENGLEWOOD 20 WASHINGTON PARK 20 NEW CITY | Partially Verified Unverified Unverified Partially Verified Unverified Partially Verified Unverified Partially Verified Partially Verified Partially Verified | |
| 20-09-325-012-0000 20-16-221-041-0000 20-15-117-010-0000 20-15-117-019-0000 20-15-117-019-0000 20-08-401-036-0000 20-08-216-014-0000 20-08-216-014-0000 20-08-302-027-0000 20-08-302-027-0000 20-08-403-017-0000 20-08-409-025-0000 20-08-409-025-0000 20-16-221-005-0000 20-16-221-005-0000 20-08-405-0000 20-08-405-0000 20-08-405-0000 20-08-405-0000 20-08-124-046-0000 20-08-124-046-0000 20-08-124-046-0000 20-08-124-046-0000 20-08-124-046-0000 20-08-124-046-0000 20-08-405-011-0000 20-08-405-011-0000 20-08-405-011-0000 20-08-405-011-0000 20-08-405-011-0000 20-08-405-011-0000 20-08-405-011-0000 20-08-405-011-0000 20-08-405-011-0000 20-08-405-011-0000 20-08-405-011-0000 20-08-405-011-0000 20-08-405-011-0000 20-08-405-011-0000 20-08-405-011-0000 20-08-405-011-0000 20-08-405-011-0000 20-08-405-011-0000 20-08-405-011-0000 20-08-405-011-0000 20-08-405-011-0000 20-08-405-011-0000 20-08-405-010-0000 20-16-211-008-0000 20-08-409-031-0000 20-08-409-031-0000 20-08-409-031-0000 20-16-211-027-0000 20-16-211-027-0000 20-16-211-027-0000 20-16-141-038-0000 | 614 W S4TH PL 5834 S STATE ST 601 E 61ST ST 5720 S CALUMET AVE 5530 S LOWE AVE 5132 S ABERDEEN ST 5035 S ABERDEEN ST 5035 S ABERDEEN ST 5145 S ABERDEEN ST 516 S BISHOP ST 5119 S CARPENTER ST 6330 S LANGLEY AVE 5204 S ABERDEEN ST 834 W S1ST PL 5759 S PERRY AVE 5747 S LAFAVETTE AVE 5222 S EMBRALD AVE 5406 S HALSTED ST 1536 W 51ST ST 5152 S MAY ST 4721 S ELIZABETH ST 5015 S HALSTED ST 5256 S UNION AVE 23 E 59TH ST 313 E 61ST ST 5133 S CARPENTER ST 5743 S LA SALLE ST 5753 S ABERDEEN ST 833 W 51ST PL 5757 S LA SALLE ST 5220 S ABERDEEN ST 834 W 535R PL 10 W 59TH ST 5220 S ABERDEEN ST 834 W 535R PL 10 W 59TH ST 5200 S EMERALD AVE 6066 S STATE ST | Owned by City | RS-3 C1-2 B2-1 RM-5 RS-3 RS-3 RS-3 RS-3 RS-3 RS-3 RS-3 RS-3 | 20 NEW CITY 20 WASHINGTON PARK 20 WOODLAWN 20 WASHINGTON PARK 20 ENGLEWOOD 20 NEW CITY 20 WOODLAWN 20 NEW CITY 20 WASHINGTON PARK 20 WASHINGTON PARK 20 WASHINGTON PARK 20 NEW CITY 20 WASHINGTON PARK 20 WESHINGTON PARK 20 NEW CITY 20 WASHINGTON PARK 20 NEW CITY 20 NEW CI | Partially Verified Unverified Partially Verified | |
| 20-09-325-012-0000 20-16-221-041-0000 20-15-117-019-0000 20-15-117-019-0000 20-16-102-057-0000 20-08-401-036-0000 20-08-216-014-0000 20-08-216-014-0000 20-08-302-027-0000 20-08-302-027-0000 20-08-302-027-0000 20-08-409-025-0000 20-08-409-025-0000 20-16-220-011-0000 20-16-220-011-0000 20-16-220-011-0000 20-08-405-027-0000 20-08-405-027-0000 20-08-405-0000 20-08-405-0000 20-08-107-017-0000 20-08-107-017-0000 20-08-405-0000 20-08-405-0000 20-08-405-0000 20-08-405-011-0000 20-08-405-011-0000 20-08-405-011-0000 20-08-405-011-0000 20-08-405-011-0000 20-08-405-011-0000 20-08-405-011-0000 20-08-405-011-0000 20-08-405-011-0000 20-08-405-011-0000 20-08-405-011-0000 20-08-405-011-0000 20-08-405-011-0000 20-08-405-011-0000 20-08-405-010-0000 20-16-219-008-0000 20-16-219-008-0000 20-16-219-008-0000 20-08-409-031-0000 20-08-409-031-0000 20-08-409-031-0000 20-08-409-031-0000 20-08-420-026-0000 20-08-409-031-0000 20-08-420-026-0000 20-08-309-016-0000 | 614 W S4TH PL 5834 S STATE ST 601 E 61ST ST 5720 S CALUMET AVE 5530 S LOWE AVE 5132 S ABERDEEN ST 5035 S ABERDEEN ST 5035 S ABERDEEN ST 554 W S2ND ST 5741 S LA SALLE ST 5116 S RISHOP ST 5129 S CARPENTER ST 6330 S LANGLEY AVE 5204 S ABERDEEN ST 834 W S1ST PL 5759 S PERRY AVE 5747 S LAFAVETTE AVE 5222 S EMBRALD AVE 5406 S HALSTED ST 1536 W 51ST ST 15136 W 51ST ST 5153 S WAST 4721 S ELIZABETH ST 5015 S HALSTED ST 1536 S UNION AVE 23 E 5971H ST 313 E 61ST ST 833 W 51ST ST 5133 S CARPENTER ST 5743 S LA SALLE ST 5713 S WABASH AVE 5203 S BISHOP ST 223 E STSTH PL 853 W 51ST PL 5757 S LA SALLE ST 5757 S LA SALLE ST 5220 S ABERDEEN ST 834 W S3RD PL 10 W 597H ST 5200 S EMBRAD AVE | Owned by City | RS-3 C1-2 B2-1 RM-5 RS-3 RS-3 RS-3 RS-3 RS-3 RS-3 RS-3 RS-3 | 20 NEW CITY 20 WASHINGTON PARK 20 WOODLAWN 20 WASHINGTON PARK 20 ENGLEWOOD 20 NEW CITY 20 WOODLAWN 20 NEW CITY 20 WOODLAWN 20 NEW CITY 20 WOODLAWN 20 NEW CITY 20 WASHINGTON PARK 20 WASHINGTON PARK 20 WASHINGTON PARK 20 NEW CITY 20 ENGLEWOOD 20 WASHINGTON PARK 20 NEW CITY | Partially Verified Unverified Unverified Partially Verified Unverified Partially Verified Unverified Partially Verified Partially Verified Partially Verified | |

| 20-08-307-018-0000 | 5137 S ELIZABETH ST | Owned by City - | RT-4 | 20 NEW CITY | Partially Verified | |
|--------------------|-----------------------|-----------------|--------------|-----------------------|--------------------|-------------|
| 20-08-311-001-0000 | 5201 S BISHOP ST | Owned by City - | RS-3 | 20 NEW CITY | Unverified | |
| 20-09-316-016-0000 | 5341 S HALSTED ST | Owned by City - | C1-2 | 20 NEW CITY | Unverified | - |
| 20-16-219-018-0000 | 5811 S LA SALLE ST | Owned by City - | RS-3 | 20 ENGLEWOOD | Unverified | - |
| 20-08-420-009-0000 | 833 W 53RD ST | Owned by City - | RS-3 | 20 NEW CITY | Unverified | |
| 20-17-207-015-0000 | 5526 S HALSTED ST | Owned by City - | B3-2 | 20 ENGLEWOOD | Partially Verified | - |
| 20-09-316-008-0000 | 5321 S HALSTED ST | Owned by City - | C1-2 | 20 NEW CITY | Unverified | - |
| 20-09-308-036-0000 | 5242 S EMERALD AVE | Owned by City - | RS-3 | 20 NEW CITY | Unverified | _ |
| 20-17-423-060-0000 | 805 W 63RD ST | Owned by City - | C1-2 | 20 ENGLEWOOD | Unverified | _ |
| 20-16-100-035-0000 | 5657 S HALSTED ST | Owned by City - | C1-2 | 20 ENGLEWOOD | Unverified | |
| 20-08-427-032-0000 | 922 W 54TH PL | Owned by City - | RS-3 | 20 NEW CITY | Unverified | |
| | | | RS-3 | | | - |
| 20-16-219-027-0000 | 5831 S LA SALLE ST | Owned by City | | 20 ENGLEWOOD | Unverified | - |
| 20-16-219-032-0000 | 5847 S LA SALLE ST | Owned by City - | RS-3 | 20 ENGLEWOOD | Unverified | - |
| 20-08-310-010-0000 | 5225 S LAFLIN ST | Owned by City - | RS-3 | 20 NEW CITY | Unverified | - |
| 20-08-404-041-0000 | 916 W 51ST PL | Owned by City - | RS-3 | 20 NEW CITY | Partially Verified | - |
| 20-08-404-021-0000 | 909 W 51ST ST | Owned by City - | RT-4 | 20 NEW CITY | Unverified | - |
| 20-15-310-026-0000 | 6036 S CALUMET AVE | Owned by City - | RM-5 | 20 WASHINGTON PARK | Unverified | - |
| 20-08-415-045-0000 | 5356 S MAY ST | Owned by City - | RS-3 | 20 NEW CITY | Unverified | - |
| 20-08-313-025-0000 | 5302 S LAFLIN ST | Owned by City - | RS-3 | 20 NEW CITY | Partially Verified | - |
| 20-08-303-029-0000 | 5120 S LOOMIS BLVD | Owned by City - | RT-4 | 20 NEW CITY | Unverified | - |
| 20-16-406-037-0000 | 5932 S STATE ST | Owned by City - | C1-2 | 20 WASHINGTON PARK | Unverified | _ |
| 20-08-314-014-0000 | 5335 S LAFLIN ST | Owned by City - | RS-3 | 20 NEW CITY | Unverified | _ |
| 20-09-329-008-0000 | 637 W 54TH PL | Owned by City - | RS-3 | 20 NEW CITY | Unverified | |
| 20-17-214-032-0000 | 5656 S GREEN ST | Owned by City - | RS-3 | 20 ENGLEWOOD | Partially Verified | |
| 20-08-313-043-0000 | 5348 S LAFLIN ST | | RS-3 | 20 NEW CITY | Unverified | |
| | | Owned by City - | | | | - |
| 20-16-121-006-0000 | 5811 S EMERALD AVE | Owned by City - | RS-3 | 20 ENGLEWOOD | Partially Verified | - |
| 20-15-123-014-0000 | 5816 S CALUMET AVE | Owned by City - | RM-5 | 20 WASHINGTON PARK | Partially Verified | - |
| 20-22-223-017-0000 | 6545 S EVANS AVE | Owned by City - | RT-4 | 20 WOODLAWN | Partially Verified | - |
| 20-09-300-042-0000 | 5152 S EMERALD AVE | Owned by City - | RS-3 | 20 NEW CITY | Partially Verified | - |
| 20-08-404-024-0000 | 901 W 51ST ST | Owned by City - | RT-4 | 20 NEW CITY | Unverified | - |
| 20-08-214-040-0000 | 5044 S MAY ST | Owned by City - | RS-3 | 20 NEW CITY | Unverified | - |
| 20-08-405-008-0000 | 841 W 51ST ST | Owned by City - | RS-3 | 20 NEW CITY | Unverified | |
| 20-08-404-018-0000 | 915 W 51ST ST | Owned by City - | RT-4 | 20 NEW CITY | Unverified | - |
| 20-15-303-036-0000 | 5952 S PRAIRIE AVE | Owned by City - | RM-5 | 20 WASHINGTON PARK | Unverified | _ |
| 20-15-117-006-0000 | 5727 S PRAIRIE AVE | Owned by City - | RM-5 | 20 WASHINGTON PARK | Partially Verified | |
| 20-08-127-008-0000 | 5019 S BISHOP ST | Owned by City - | RT-4 | 20 NEW CITY | Unverified | |
| | | | RT-4 | | | - |
| 20-15-306-019-0000 | 6000 S WABASH AVE | Owned by City - | | 20 WASHINGTON PARK | Unverified | - |
| 20-16-100-072-0000 | 5648 S EMERALD AVE | Owned by City - | RS-3 | 20 ENGLEWOOD | Partially Verified | - |
| 20-16-219-053-0000 | 5826 S PERRY AVE | Owned by City - | M1-1 | 20 WASHINGTON PARK | Partially Verified | - |
| 20-08-215-031-0000 | 5020 S ABERDEEN ST | Owned by City - | RS-3 | 20 NEW CITY | Partially Verified | - |
| 20-16-101-052-0000 | 5600 S UNION AVE | Owned by City - | RS-3 | 20 ENGLEWOOD | Unverified | - |
| 20-07-230-037-0000 | 5046 S ASHLAND AVE | Owned by City - | B3-2 | 20 NEW CITY | Unverified | - |
| 20-09-329-016-0000 | 619 W 54TH PL | Owned by City - | RS-3 | 20 NEW CITY | Unverified | |
| 20-08-217-017-0000 | 5043 S CARPENTER ST | Owned by City - | RS-3 | 20 NEW CITY | Unverified | - |
| 20-16-100-012-0000 | 5537 S HALSTED ST | Owned by City - | B3-2 | 20 ENGLEWOOD | Partially Verified | - |
| 20-08-406-034-0000 | 926 W 52ND ST | Owned by City - | RS-3 | 20 NEW CITY | Unverified | _ |
| 20-08-216-041-0000 | 1046 W 51ST ST | Owned by City - | B3-2 | 20 NEW CITY | Unverified | |
| 20-15-304-029-0000 | 5928 S CALUMET AVE | Owned by City - | RM-5 | 20 WASHINGTON PARK | Partially Verified | |
| 20-15-113-009-0000 | 5717 S STATE ST | Owned by City - | B1-2 | 20 WASHINGTON PARK | Unverified | |
| | | | | | | |
| 20-15-301-009-0000 | 5940 S STATE ST | Owned by City | C1-2 | 20 WASHINGTON PARK | Partially Verified | - |
| 20-08-407-023-0000 | 842 W 52ND ST | Owned by City - | RS-3 | 20 NEW CITY | Unverified | - |
| 20-08-214-036-0000 | 5032 S MAY ST | Owned by City - | RS-3 | 20 NEW CITY | Unverified | - |
| 20-08-416-016-0000 | 5341 S MAY ST | Owned by City - | RS-3 | 20 NEW CITY | Unverified | - |
| 20-15-312-039-0000 | 6246 S WABASH AVE | Owned by City - | C1-2 | 20 WASHINGTON PARK | Partially Verified | - |
| 20-16-100-014-0000 | 5541 S HALSTED ST | Owned by City - | B3-2 | 20 ENGLEWOOD | Partially Verified | - |
| 20-08-221-019-0000 | 858 W 51ST ST | Owned by City - | C1-2 | 20 NEW CITY | Partially Verified | |
| 20-08-422-012-0000 | 841 W 53RD PL | Owned by City - | RS-3 | 20 NEW CITY | Unverified | - |
| 20-08-408-029-0000 | 5212 S MAY ST | Owned by City - | RS-3 | 20 NEW CITY | Unverified | _ |
| 20-08-422-021-0000 | 819 W 53RD PL | Owned by City - | RS-3 | 20 NEW CITY | Unverified | _ |
| 20-08-418-024-0000 | 5300 S MORGAN ST | Owned by City - | RS-3 | 20 NEW CITY | Unverified | |
| 20-16-102-060-0000 | 5542 S LOWE AVE | Owned by City - | RS-3 | 20 ENGLEWOOD | Unverified | |
| 20-16-218-046-0000 | 5822 S LA SALLE ST | Owned by City - | RS-3 | 20 ENGLEWOOD | Partially Verified | |
| | | | RS-2 | | Verified | 2/2/2008 |
| 25-04-124-052-0000 | 9010 S UNION AVE | Owned by City - | | 21 AUBURN GRESHAM | | 2/2/2008 - |
| 25-05-220-016-0000 | 8957 S CARPENTER ST | Owned by City - | RS-2 | 21 WASHINGTON HEIGHTS | Verified | 8/12/2009 - |
| 25-09-206-032-0000 | 9522 S LAFAYETTE AVE | Owned by City - | RS-3 | 21 ROSELAND | Verified | 6/13/2002 - |
| 20-33-117-004-0000 | 719 W 81ST ST | Owned by City - | RS-3 | 21 AUBURN GRESHAM | Unverified | - |
| 20-33-117-018-0000 | 8121 S EMERALD AVE | Owned by City - | RS-3 | 21 AUBURN GRESHAM | Unverified | - |
| 20-32-330-026-0000 | 8634 S RACINE AVE | Owned by City - | B3-1 | 21 AUBURN GRESHAM | Unverified | - |
| 20-33-308-008-0000 | 8516 S GIVINS CT | Owned by City - | RS-3 | 21 AUBURN GRESHAM | Unverified | |
| 20-32-430-022-0000 | 849 W 86TH ST | Owned by City - | RS-3 | 21 AUBURN GRESHAM | Unverified | |
| 20-32-107-030-0000 | 7942 S RACINE AVE | Owned by City - | B3-1 | 21 AUBURN GRESHAM | Unverified | |
| 25-04-412-018-0000 | 9442 S LA SALLE ST | Owned by City - | RS-2 | 21 ROSELAND | Verified | 6/24/2008 - |
| 25-05-120-008-0000 | 8939 S LOOMIS ST | Owned by City - | RT-3.5 | 21 WASHINGTON HEIGHTS | Unverified | - |
| 25-05-409-013-0000 | 9242 S VINCENNES AVE | Owned by City - | C1-1 | 21 WASHINGTON HEIGHTS | Unverified | |
| 25-06-207-068-0000 | 8868 S WINCHESTER AVE | Owned by City - | RS-2 | 21 AUBURN GRESHAM | Unverified | _ |
| 25-04-412-003-0000 | 9409 S WENTWORTH AVE | Owned by City - | RS-3 | 21 ROSELAND | Unverified | - |
| 25-05-111-025-0000 | 8818 S LOOMIS ST | Owned by City - | RS-3 | 21 AUBURN GRESHAM | Unverified | - |
| 25-05-111-025-0000 | 446 W 95TH PL | | RS-3 RS-2 | 21 WASHINGTON HEIGHTS | Unverified | _ |
| | | Owned by City - | | | | - |
| 25-05-112-033-0000 | 1335 W 89TH ST | Owned by City Y | RS-3 | 21 WASHINGTON HEIGHTS | Partially Verified | - |
| 25-04-206-051-0000 | 8836 S YALE AVE | Owned by City - | RS-2 | 21 ROSELAND | Partially Verified | 11/9/1966 - |
| 20-32-412-042-0000 | 8456 S SANGAMON ST | Owned by City - | RS-3 | 21 AUBURN GRESHAM | Verified | 7/31/1992 - |
| 20-33-117-013-0000 | 661 W 81ST ST | Owned by City - | RS-3 | 21 AUBURN GRESHAM | Unverified | - |
| 20-33-309-008-0000 | 8519 S GIVINS CT | Owned by City - | RS-3 | 21 AUBURN GRESHAM | Unverified | - |
| 20-32-418-025-0000 | 8508 S CARPENTER ST | Owned by City - | RS-3 | 21 AUBURN GRESHAM | Unverified | - |
| 20-32-430-025-0000 | 8680 S VINCENNES AVE | Owned by City - | M1-2 | 21 AUBURN GRESHAM | Unverified | |
| 25-05-225-032-0000 | 8920 S HALSTED ST | Owned by City - | RS-2 | 21 AUBURN GRESHAM | Unverified | |
| 25-05-409-014-0000 | 9246 S VINCENNES AVE | Owned by City - | C1-1 | 21 WASHINGTON HEIGHTS | Unverified | |
| 25-04-408-028-0000 | 9313 S WENTWORTH AVE | Owned by City - | RS-3 | 21 ROSELAND | Unverified | - |
| 25-09-201-004-0000 | 315 W 95TH ST | Owned by City - | B3-1 | 21 ROSELAND | Unverified | - |
| 25-09-206-015-0000 | 9523 S PERRY AVE | Owned by City - | RS-3 | 21 ROSELAND | Unverified | - |
| | | | | | | 3/20/1973 - |
| 20-33-121-048-0000 | 8143 S NORMAL AVE | Owned by City - | M1-1 | 21 CHATHAM | Partially Verified | |
| 20-32-107-037-0000 | 7946 S RACINE AVE | Owned by City - | B3-1 | 21 AUBURN GRESHAM | Partially Verified | - |
| 20-17-427-015-0000 | 9637 S CARPENTER ST | Owned by City - | RS-2 | 21 WASHINGTON HEIGHTS | Unverified | - |
| 20-33-117-015-0000 | 657 W 81ST ST | Owned by City - | RS-3 | 21 AUBURN GRESHAM | Unverified | - |
| 20-33-117-026-0000 | 700 W 81ST PL | Owned by City - | RS-3 | 21 AUBURN GRESHAM | Unverified | - |
| 20-33-121-018-0000 | 443 W 81ST ST | Owned by City - | B3-1 | 21 CHATHAM | Unverified | |
| 20-32-330-025-0000 | 8630 S RACINE AVE | Owned by City - | B3-1 | 21 AUBURN GRESHAM | Unverified | - |
| 20-33-309-025-0000 | 8428 S GILBERT CT | Owned by City - | RS-3 | 21 AUBURN GRESHAM | Unverified | - |
| 20-32-414-008-0000 | 8433 S PEORIA ST | Owned by City - | RS-3 | 21 AUBURN GRESHAM | Unverified | |
| 20-32-428-038-0000 | 8635 S MORGAN ST | Owned by City - | RS-3 | 21 AUBURN GRESHAM | Verified | 12/7/2001 - |
| 20-32-430-023-0000 | 8676 S VINCENNES AVE | Owned by City - | M1-2 | 21 AUBURN GRESHAM | Unverified | - |
| | | | | | | |

| 20-33-314-008-0000 | 8645 S VINCENNES AVE | Owned by City - | M1-1 | 21 AUBURN GRESHAM | Unverified | - |
|------------------------------------------|----------------------------------------------|------------------------------------|------------------|------------------------------------------------|--------------------------|--------------|
| 20-33-110-060-0000 | 8013 S UNION AVE | Owned by City - | RS-3 | 21 AUBURN GRESHAM | Unverified | |
| 20-33-117-002-0000 | 723 W 81ST ST | Owned by City - | RS-3 | 21 AUBURN GRESHAM | Unverified | |
| 25-05-120-006-0000 | 8929 S LOOMIS ST | Owned by City - | RT-3.5 | 21 WASHINGTON HEIGHTS | Unverified | - |
| 25-05-120-007-0000 25-05-120-009-0000 | 8935 S LOOMIS ST 8945 S LOOMIS ST | Owned by City - | RT-3.5 RT-3.5 | 21 WASHINGTON HEIGHTS 21 WASHINGTON HEIGHTS | Unverified Unverified | |
| 25-04-408-030-0000 | 9354 S LA SALLE ST | Owned by City - Owned by City - | RS-2 | 21 ROSELAND | Unverified | |
| 25-09-204-024-0000 | 9530 S LA SALLE ST | Owned by City - | RS-2 | 21 ROSELAND | Unverified | |
| 25-04-412-024-0000 | 158 W 95TH ST | Owned by City - | B1-1 | 21 ROSELAND | Partially Verified | 9/2/1970 - |
| 20-33-121-012-0000 | 8117 S NORMAL AVE | Owned by City - | RS-3 | 21 CHATHAM | Unverified | - |
| 20-32-215-019-0000 | 8002 S HALSTED ST | Owned by City - | B1-2 | 21 AUBURN GRESHAM | Unverified | |
| 20-33-311-012-0000 | 648 W 86TH ST | Owned by City - | RS-2 | 21 AUBURN GRESHAM | Unverified | - |
| 20-33-314-007-0000 | 8647 S VINCENNES AVE | Owned by City - | M1-1 | 21 AUBURN GRESHAM | Unverified | - |
| 20-32-107-029-0000 | 7932 S RACINE AVE | Owned by City - | B3-1 | 21 AUBURN GRESHAM | Unverified | |
| 25-05-409-011-0000 | 9236 S VINCENNES AVE | Owned by City - | C1-1 | 21 WASHINGTON HEIGHTS | Unverified | |
| 25-04-410-039-0000 | 9351 S PERRY AVE | Owned by City - | RS-2 | 21 ROSELAND | Unverified | |
| 25-05-111-033-0000 | 8852 S LOOMIS ST | Owned by City - | RT-3.5 | 21 AUBURN GRESHAM | Unverified | - |
| 25-09-202-041-0000 | 9546 S YALE AVE | Owned by City - | RS-2 | 21 ROSELAND | Unverified | 40/20/2004 |
| 20-32-430-026-0000 20-17-329-010-0000 | 8682 S VINCENNES AVE 8123 S LOOMIS BLVD | Owned by City - Owned by City - | M1-2 RS-3 | 21 AUBURN GRESHAM 21 AUBURN GRESHAM | Verified Unverified | 10/28/2004 - |
| 20-33-117-014-0000 | 659 W 81ST ST | Owned by City - Owned by City - | RS-3 | 21 AUBURN GRESHAM | Unverified | |
| 20-32-215-022-0000 | 8010 S HALSTED ST | Owned by City - | B1-2 | 21 AUBURN GRESHAM | Unverified | |
| 20-33-122-025-0000 | 8208 S EMERALD AVE | Owned by City - | RS-3 | 21 AUBURN GRESHAM | Unverified | |
| 20-33-308-007-0000 | 8500 S GIVINS CT | Owned by City - | RS-3 | 21 AUBURN GRESHAM | Unverified | - |
| 20-33-309-040-0000 | 8604 S VINCENNES AVE | Owned by City - | M1-2 | 21 AUBURN GRESHAM | Unverified | - |
| 20-32-415-038-0000 | 8446 S HALSTED ST | Owned by City - | C1-2 | 21 AUBURN GRESHAM | Unverified | |
| 25-05-212-030-0000 | 8830 S MORGAN ST | Owned by City - | RS-2 | 21 AUBURN GRESHAM | Verified | 9/30/1997 - |
| 25-05-409-012-0000 | 9240 S VINCENNES AVE | Owned by City - | C1-1 | 21 WASHINGTON HEIGHTS | Unverified | |
| 25-08-216-005-0000 | 9773 S RACINE AVE | Owned by City - | RS-3 | 21 WASHINGTON HEIGHTS | Unverified | - |
| 25-04-405-023-0000 | 9218 S PERRY AVE | Owned by City - | RS-2 | 21 ROSELAND | Unverified | |
| 25-04-413-023-0000 25-09-205-024-0000 | 9425 S LA SALLE ST 9528 S PERRY AVE | Owned by City - Owned by City - | RS-2 RS-3 | 21 ROSELAND 21 ROSELAND | Unverified Unverified | |
| 20-32-323-002-0000 | 8607 S ASHLAND AVE | Owned by City - | B1-1 | 21 AUBURN GRESHAM | Verified | 4/30/1999 - |
| 20-32-323-002-0000 | 662 W 81ST PL | Owned by City - | RS-3 | 21 AUBURN GRESHAM | Unverified | |
| 20-33-121-009-0000 | 459 W 81ST ST | Owned by City - | RS-3 | 21 CHATHAM | Unverified | _ |
| 20-33-309-013-0000 | 8529 S GIVINS CT | Owned by City - | RS-3 | 21 AUBURN GRESHAM | Unverified | |
| 20-32-430-027-0000 | 8684 S VINCENNES AVE | Owned by City - | M1-2 | 21 AUBURN GRESHAM | Unverified | - |
| 20-32-430-040-0000 | 8694 S VINCENNES AVE | Owned by City - | B3-1 | 21 AUBURN GRESHAM | Unverified | - |
| 20-32-107-033-0000 | 7950 S RACINE AVE | Owned by City - | B3-1 | 21 AUBURN GRESHAM | Unverified | - |
| 20-32-114-036-0000 | 8058 S ELIZABETH ST | Owned by City - | RS-3 | 21 AUBURN GRESHAM | Unverified | |
| 20-33-109-028-0000 | 720 W 81ST ST | Owned by City - | RS-3 | 21 AUBURN GRESHAM | Unverified | |
| 25-04-405-022-0000 | 9214 S PERRY AVE | Owned by City - | RS-2 | 21 ROSELAND | Unverified | |
| 25-04-409-016-0000 | 9334 S PERRY AVE | Owned by City - | RS-2 | 21 ROSELAND | Unverified | - |
| 25-05-111-034-0000 | 8854 S LOOMIS ST | Owned by City - | RT-3.5 | 21 AUBURN GRESHAM | Unverified | - |
| 25-09-201-010-0000 | 9515 S HARVARD AVE | Owned by City - | RS-2 | 21 ROSELAND | Unverified | |
| 25-05-204-012-0000 20-33-121-017-0000 | 8739 S MORGAN ST 8104 S VINCENNES AVE | Owned by City - Owned by City - | RS-2 B3-1 | 21 AUBURN GRESHAM 21 CHATHAM | Unverified Unverified | - |
| 20-33-121-017-0000 | 8012 S HALSTED ST | Owned by City - | B1-2 | 21 AUBURN GRESHAM | Unverified | |
| 20-32-403-002-0000 | 8303 S CARPENTER ST | Owned by City - | RS-3 | 21 AUBURN GRESHAM | Unverified | - |
| 20-33-306-016-0000 | 8352 S KERFOOT AVE | Owned by City - | RS-3 | 21 AUBURN GRESHAM | Unverified | - |
| 20-32-430-028-0000 | 8688 S VINCENNES AVE | Owned by City - | M1-2 | 21 AUBURN GRESHAM | Unverified | = = |
| 20-32-430-039-0000 | 8690 S VINCENNES AVE | Owned by City - | M1-2 | 21 AUBURN GRESHAM | Unverified | |
| 25-05-225-033-0000 | 8924 S HALSTED ST | Owned by City - | RS-2 | 21 AUBURN GRESHAM | Unverified | |
| 25-05-232-016-0000 | 9045 S GREEN ST | Owned by City - | M1-1 | 21 AUBURN GRESHAM | Unverified | |
| 25-05-232-017-0000 | 9057 S GREEN ST | Owned by City - | M1-1 | 21 AUBURN GRESHAM | Unverified | |
| 25-04-108-025-0000 | 8838 S EMERALD AVE | Owned by City - | RS-2 | 21 AUBURN GRESHAM | Unverified | - |
| 25-08-200-005-0000 | 1149 W 95TH ST | Owned by City - | B3-1 | 21 WASHINGTON HEIGHTS | Unverified | - |
| 25-05-111-032-0000 20-33-300-015-0000 | 8848 S LOOMIS ST 729 W 83RD ST | Owned by City - Owned by City - | RS-3 M1-2 | 21 AUBURN GRESHAM 21 AUBURN GRESHAM | Unverified Verified | 4/23/2002 - |
| 25-04-412-017-0000 | 9434 S LA SALLE ST | Owned by City - | RS-3 | 21 ROSELAND | Verified | 3/13/2003 - |
| 20-33-300-016-0000 | 8401 S HALSTED ST | Owned by City - | M1-2 | 21 AUBURN GRESHAM | Verified | 1/12/2001 - |
| 20-32-215-018-0000 | 8000 S HALSTED ST | Owned by City - | B1-2 | 21 AUBURN GRESHAM | Unverified | - |
| 20-33-309-042-0000 | 8600 S VINCENNES AVE | Owned by City - | M1-2 | 21 AUBURN GRESHAM | Unverified | |
| 20-32-430-024-0000 | 8678 S VINCENNES AVE | Owned by City - | M1-2 | 21 AUBURN GRESHAM | Unverified | - |
| 20-32-126-019-0000 | 1435 W 82ND ST | Owned by City - | RS-3 | 21 AUBURN GRESHAM | Unverified | |
| 20-33-108-027-0000 | 8044 S EMERALD AVE | Owned by City - | RS-3 | 21 AUBURN GRESHAM | Unverified | - |
| 20-33-117-003-0000 | 721 W 81ST ST | Owned by City - | RS-3 | 21 AUBURN GRESHAM | Unverified | - |
| 25-05-208-019-0000 | 8749 S GENOA AVE | Owned by City - | RS-2 RS-2 | 21 AUBURN GRESHAM | Unverified | |
| 25-06-211-048-0000 25-04-100-024-0000 | 8842 S PAULINA ST 8751 S EMERALD AVE | Owned by City - Owned by City - | RS-2 | 21 AUBURN GRESHAM 21 AUBURN GRESHAM | Unverified Unverified | |
| 25-04-202-001-0000 | 8731 S HARVARD AVE | Owned by City - | RS-2 | 21 ROSELAND | Unverified | |
| 25-04-408-020-0000 | 9334 S LA SALLE ST | Owned by City - | RS-2 | 21 ROSELAND | Unverified | _ |
| 25-04-412-010-0000 | 9445 S WENTWORTH AVE | Owned by City - | RS-3 | 21 ROSELAND | Unverified | - |
| 25-09-115-029-0000 | 9640 S EGGLESTON AVE | Owned by City - | RS-2 | 21 WASHINGTON HEIGHTS | Unverified | - |
| 20-33-121-036-0000 | 8146 S VINCENNES AVE | Owned by City - | RS-3 | 21 CHATHAM | Unverified | - |
| 20-31-423-029-0000 | 1956 W 87TH ST | Owned by City - | B1-1 | 21 AUBURN GRESHAM | Partially Verified | |
| 25-06-211-039-0000 | 1710 W 89TH ST | Owned by City - | RS-2 | 21 AUBURN GRESHAM | Unverified | - |
| 20-33-314-015-0000 | 8612 S EMERALD AVE | Owned by City - | M1-1 | 21 AUBURN GRESHAM | Partially Verified | |
| 20-32-230-022-0000 20-33-121-028-0000 | 8212 S HALSTED ST 8139 S NORMAL AVE | Owned by City - Owned by City - | B1-1 RS-3 | 21 AUBURN GRESHAM 21 CHATHAM | Unverified Unverified | |
| 20-33-121-028-0000 | 8442 S HALSTED ST | Owned by City - | C1-2 | 21 AUBURN GRESHAM | Unverified | |
| 20-32-407-033-0000 | 8340 S HALSTED ST | Owned by City - | B1-1 | 21 AUBURN GRESHAM | Unverified | _ |
| 20-33-121-011-0000 | 8115 S NORMAL AVE | Owned by City - | RS-3 | 21 CHATHAM | Unverified | |
| 25-05-227-012-0000 | 9033 S MAY ST | Owned by City - | RS-2 | 21 WASHINGTON HEIGHTS | Partially Verified | - |
| 20-32-323-001-0000 | 1551 W 86TH ST | Owned by City - | B1-1 | 21 AUBURN GRESHAM | Partially Verified | - |
| 20-33-116-015-0000 | 8139 S HALSTED ST | Owned by City - | C1-2 | 21 AUBURN GRESHAM | Unverified | - |
| 20-32-415-040-0000 | 8450 S HALSTED ST | Owned by City - | C1-2 | 21 AUBURN GRESHAM | Unverified | - |
| 20-33-120-006-0000 | 513 W 81ST ST | Owned by City - | RS-3 | 21 CHATHAM | Partially Verified | - |
| 20-33-300-013-0000 20-33-309-041-0000 | 8335 S HALSTED ST 8602 S VINCENNES AVE | Owned by City - Owned by City - | M1-2 M1-2 | 21 AUBURN GRESHAM 21 AUBURN GRESHAM | Unverified Unverified | - |
| 20-33-121-051-0000 | 501 W 81ST PL | Owned by City - | RS-3 | 21 CHATHAM | Unverified | - |
| 25-05-120-024-0000 | 8959 S LOOMIS ST | Owned by City - | RT-3.5 | 21 WASHINGTON HEIGHTS | Unverified | - |
| 20-32-230-021-0000 | 8228 S HALSTED ST | Owned by City - | B1-1 | 21 AUBURN GRESHAM | Unverified | |
| 25-04-206-024-0000 | 8861 S PRINCETON AVE | Owned by City - | RS-2 | 21 ROSELAND | Unverified | - |
| 20-33-314-006-0000 | 8651 S VINCENNES AVE | Owned by City - | M1-1 | 21 AUBURN GRESHAM | Unverified | - |
| 20-32-420-032-0000 | 8532 S SANGAMON ST | Owned by City - | RS-3 | 21 AUBURN GRESHAM | Partially Verified | - |
| 20-33-108-014-0000 | 8055 S HALSTED ST | Owned by City - | B1-2 | 21 AUBURN GRESHAM | Unverified | - |
| 20-32-426-020-0000 | 8616 S CARPENTER ST | Owned by City - | RS-3 | 21 AUBURN GRESHAM | Partially Verified | - |
| 25-05-200-010-0000 | 8721 S RACINE AVE | Owned by City - | RS-3 | 21 AUBURN GRESHAM | Partially Verified | - |
| 20-33-121-049-0000 20-33-306-039-0000 | 8144 S VINCENNES AVE 8474 S VINCENNES AVE | Owned by City - Owned by City - | RS-3 M1-2 | 21 CHATHAM 21 AUBURN GRESHAM | Unverified Unverified | - |
| 20 33 300 033 0000 | S., T. S VINCENNES AVE | Switca by City - | IVI1-2 | 22 AUDUMN UNESTIAM | Juvernieu | - |
| | | | | | | |

| 20-33-300-011-0000 | 8331 S HALSTED ST | Owned by City | - | M1-2 | 21 AUBURN GRESHAM | Unverified | - | - |
|------------------------------------------|----------------------------------------------------|--------------------------------|---|--------------|--------------------------------------------|--------------------------|---|--------------|
| 20-32-420-031-0000 | 8530 S SANGAMON ST | Owned by City | - | RS-3 | 21 AUBURN GRESHAM | Partially Verified | - | - |
| 20-32-415-039-0000 | 8448 S HALSTED ST | Owned by City | - | C1-2 | 21 AUBURN GRESHAM | Unverified | - | - |
| 25-05-232-019-0000 | 9063 S GREEN ST | Owned by City | - | M1-1 | 21 AUBURN GRESHAM | Unverified | - | - |
| 20-32-215-020-0000 | 8006 S HALSTED ST | Owned by City | - | B1-2 B1-2 | 21 AUBURN GRESHAM | Unverified Unverified | - | - |
| 20-33-108-013-0000 25-09-123-027-0000 | 8053 S HALSTED ST 9738 S EGGLESTON AVE | Owned by City Owned by City | - | RS-2 | 21 AUBURN GRESHAM 21 WASHINGTON HEIGHTS | Unverified | _ | - |
| 20-32-215-021-0000 | 8008 S HALSTED ST | Owned by City | _ | B1-2 | 21 AUBURN GRESHAM | Unverified | _ | _ |
| 25-04-206-023-0000 | 8859 S PRINCETON AVE | Owned by City | _ | RS-2 | 21 ROSELAND | Unverified | _ | _ |
| 25-05-232-020-0000 | 9065 S GREEN ST | Owned by City | _ | M1-1 | 21 AUBURN GRESHAM | Unverified | _ | _ |
| 25-04-408-021-0000 | 9342 S LA SALLE ST | Owned by City | - | RS-2 | 21 ROSELAND | Partially Verified | - | - |
| 20-33-306-025-0000 | 8378 S KERFOOT AVE | Owned by City | - | RS-3 | 21 AUBURN GRESHAM | Partially Verified | - | - |
| 20-33-120-005-0000 | 509 W 81ST ST | Owned by City | - | RS-3 | 21 CHATHAM | Partially Verified | - | - |
| 20-33-120-008-0000 | 515 W 81ST ST | Owned by City | - | RS-3 | 21 CHATHAM | Partially Verified | - | - |
| 20-33-308-026-0000 | 8622 S VINCENNES AVE | Owned by City | - | M1-2 | 21 AUBURN GRESHAM | Unverified | - | - |
| 25-05-119-028-0000 | 8902 S LOOMIS ST | Owned by City | - | B2-1.5 | 21 WASHINGTON HEIGHTS | Partially Verified | - | - |
| 20-31-423-030-0000 | 1954 W 87TH ST | Owned by City | - | B1-1 | 21 AUBURN GRESHAM | Partially Verified | - | - |
| 20-33-300-012-0000 | 8333 S HALSTED ST | Owned by City | - | M1-2 | 21 AUBURN GRESHAM | Unverified | - | - |
| 25-04-209-012-0000 | 104 W 91ST ST | Owned by City | - | M1-1 | 21 ROSELAND | Partially Verified | - | - |
| 25-08-103-022-0000 | 9605 S BISHOP ST | Owned by City | - | RS-2 | 21 WASHINGTON HEIGHTS | Unverified | - | - |
| 25-04-208-008-0000 | 8930 S HOLLAND RD | Owned by City Owned by City | - | M1-2 | 21 ROSELAND | Unverified Unverified | - | - |
| 20-31-231-029-0000 25-05-232-018-0000 | 8230 S ASHLAND AVE 9059 S GREEN ST | Owned by City | - | B1-1 M1-1 | 21 AUBURN GRESHAM 21 AUBURN GRESHAM | Unverified | _ | |
| 20-33-116-014-0000 | 8137 S HALSTED ST | Owned by City | - | C1-2 | 21 AUBURN GRESHAM | Unverified | - | |
| 16-26-102-021-0000 | 2241 S SPRINGFIELD AVE | Owned by City | _ | RT-4 | 22 SOUTH LAWNDALE | Unverified | _ | _ |
| 19-03-300-001-0000 | 4301 S CICERO AVE | Owned by City | _ | B3-1 | 22 GARFIELD RIDGE | Unverified | _ | _ |
| 16-27-401-002-0000 | 4343 W 26TH ST | Owned by City | - | B3-1 | 22 SOUTH LAWNDALE | Verified | | 7/12/1979 - |
| 16-27-204-032-0000 | 2216 S KEDVALE AVE | Owned by City | - | RS-3 | 22 NORTH LAWNDALE | Verified | | 11/14/1997 - |
| 16-27-202-008-0000 | 2217 S KOLIN AVE | Owned by City | - | B3-2 | 22 NORTH LAWNDALE | Unverified | - | - |
| 16-27-202-023-0000 | 2255 S KOLIN AVE | Owned by City | - | RT-4 | 22 NORTH LAWNDALE | Unverified | - | - |
| 19-03-300-002-0000 | 4313 S CICERO AVE | Owned by City | - | B3-1 | 22 GARFIELD RIDGE | Unverified | - | - |
| 19-03-300-003-0000 | 4325 S CICERO AVE | Owned by City | - | B3-1 | 22 GARFIELD RIDGE | Partially Verified | - | - |
| 19-04-431-026-0000 | 4620 S CICERO AVE | Owned by City | - | B3-2 | 22 GARFIELD RIDGE | Verified | | 9/30/1987 - |
| 16-26-102-010-0000 | 3837 W CERMAK RD | Owned by City | - | C1-2 | 22 SOUTH LAWNDALE | Unverified | - | - |
| 16-27-201-040-0000 | 2214 S KOLIN AVE | Owned by City | - | B3-2 | 22 NORTH LAWNDALE | Unverified | - | |
| 19-04-431-025-0000 | 4618 S CICERO AVE | Owned by City | - | B3-2 | 22 GARFIELD RIDGE | Verified | | 9/30/1987 - |
| 16-26-102-031-0000 | 2303 S SPRINGFIELD AVE | Owned by City | - | RT-4 | 22 SOUTH LAWNDALE | Unverified | - | - |
| 16-26-210-011-0000 | 3435 W 23RD ST | Owned by City | - | RT-4 | 22 SOUTH LAWNDALE | Unverified | - | - |
| 16-26-204-007-0000 | 3337 W CERMAK RD | Owned by City | - | C1-2 | 22 SOUTH LAWNDALE | Unverified | - | - |
| 16-27-201-041-0000 16-26-102-009-0000 | 2216 S KOLIN AVE 3839 W CERMAK RD | Owned by City Owned by City | - | RS-3 RT-4 | 22 NORTH LAWNDALE 22 SOUTH LAWNDALE | Unverified Unverified | - | - |
| 16-26-201-004-0000 | 2217 S DRAKE AVE | Owned by City | | C1-2 | 22 SOUTH LAWNDALE | Unverified | | |
| 16-27-202-014-0000 | 2233 S KOLIN AVE | Owned by City | _ | RS-3 | 22 NORTH LAWNDALE | Unverified | _ | _ |
| 16-27-202-022-0000 | 2251 S KOLIN AVE | Owned by City | _ | RS-3 | 22 NORTH LAWNDALE | Verified | | 3/27/1991 - |
| 16-27-401-001-0000 | 4345 W 26TH ST | Owned by City | _ | B3-1 | 22 SOUTH LAWNDALE | Verified | | 7/12/1979 - |
| 19-03-300-004-0000 | 4337 S CICERO AVE | Owned by City | - | B3-1 | 22 GARFIELD RIDGE | Partially Verified | - | |
| 16-27-203-056-0000 | 4230 W OGDEN AVE | Owned by City | - | C1-2 | 22 NORTH LAWNDALE | Unverified | - | - |
| 16-27-426-029-0000 | 3024 S TRIPP AVE | Owned by City | - | RS-3 | 22 SOUTH LAWNDALE | Unverified | - | - |
| 16-27-203-054-0000 | 4236 W OGDEN AVE | Owned by City | - | C1-2 | 22 NORTH LAWNDALE | Unverified | - | - |
| 16-27-203-057-0000 | 4228 W OGDEN AVE | Owned by City | - | C1-2 | 22 NORTH LAWNDALE | Unverified | - | - |
| 16-27-202-010-0000 | 2223 S KOLIN AVE | Owned by City | - | RS-3 | 22 NORTH LAWNDALE | Unverified | - | - |
| 19-04-421-025-0000 | 4520 S LAMON AVE | Owned by City | - | RS-2 | 22 GARFIELD RIDGE | Unverified | - | - |
| 16-27-203-055-0000 | 4232 W OGDEN AVE | Owned by City | - | C1-2 | 22 NORTH LAWNDALE | Unverified | - | - |
| 16-27-202-009-0000 | 2221 S KOLIN AVE | Owned by City | - | RS-3 | 22 NORTH LAWNDALE | Unverified | - | - |
| 16-27-203-058-0000 | 4226 W OGDEN AVE | Owned by City | - | C1-2 | 22 NORTH LAWNDALE | Unverified | - | - |
| 19-08-428-011-0000 | 5931 S ARCHER AVE | Owned by City | - | M1-1 | 23 GARFIELD RIDGE 23 GARFIELD RIDGE | Unverified Unverified | - | - |
| 19-08-428-061-0000 19-10-408-041-0000 | 5915 S ARCHER AVE 4017 W 51ST ST | Owned by City Owned by City | - | B3-1 M1-1 | 23 GARFIELD RIDGE 23 ARCHER HEIGHTS | Unverified | - | - |
| 19-17-213-029-0000 | 5640 W 57TH ST | Owned by City | - | RS-2 | 23 GARFIELD RIDGE | Unverified | - | - |
| 19-17-213-030-0000 | 5644 W 57TH ST | Owned by City | _ | RS-2 | 23 GARFIELD RIDGE | Unverified | _ | - |
| 19-17-214-002-0000 | 5651 W 56TH ST | Owned by City | _ | RS-2 | 23 GARFIELD RIDGE | Unverified | _ | _ |
| 16-23-226-017-0000 | 1547 S HOMAN AVE | Owned by City | - | RT-4 | 24 NORTH LAWNDALE | Unverified | - | - |
| 16-24-105-023-0000 | 3132 W 15TH PL | Owned by City | - | RM-5 | 24 NORTH LAWNDALE | Unverified | - | - |
| 16-24-103-026-0000 | 1326 S ALBANY AVE | Owned by City | - | RM-5 | 24 NORTH LAWNDALE | Partially Verified | | 12/28/1999 - |
| 16-22-225-026-0000 | 1524 S TRIPP AVE | Owned by City | - | RT-4 | 24 NORTH LAWNDALE | Unverified | - | - |
| 16-22-228-011-0000 | 1531 S KEDVALE AVE | Owned by City | - | RT-4 | 24 NORTH LAWNDALE | Unverified | - | - |
| 16-22-219-007-0000 | 1417 S KEELER AVE | Owned by City | - | RT-4 | 24 NORTH LAWNDALE | Unverified | - | - |
| 16-14-426-005-0000 | 3545 W GRENSHAW ST | Owned by City | - | RT-4 | 24 NORTH LAWNDALE | Unverified | - | - |
| 16-14-426-020-0000 | 1142 S ST LOUIS AVE | Owned by City | - | PD 793 | 24 NORTH LAWNDALE | Unverified | - | - |
| 16-14-426-033-0000 | 3512 W ROOSEVELT RD | Owned by City | - | PD 793 | 24 NORTH LAWNDALE | Unverified | - | = |
| 16-15-427-012-0000 16-23-317-011-0000 | 4129 W GRENSHAW ST 2125 S PULASKI RD | Owned by City Owned by City | - | C1-2 B3-2 | 24 NORTH LAWNDALE 24 NORTH LAWNDALE | Unverified Unverified | - | - |
| 16-23-322-035-0000 | 3700 W OGDEN AVE | Owned by City | | C1-2 | 24 NORTH LAWNDALE | Unverified | | |
| 16-23-417-035-0000 | 1960 S TRUMBULL AVE | Owned by City | _ | RT-4 | 24 NORTH LAWNDALE | Unverified | - | - |
| 16-23-419-016-0000 | 1949 S HOMAN AVE | Owned by City | - | RT-4 | 24 NORTH LAWNDALE | Unverified | - | - |
| 16-24-304-018-0000 | 1951 S TROY ST | Owned by City | - | C1-2 | 24 NORTH LAWNDALE | Unverified | - | - |
| 16-23-419-015-0000 | 1941 S HOMAN AVE | Owned by City | - | RT-4 | 24 NORTH LAWNDALE | Unverified | - | - |
| 16-24-309-013-0000 | 3031 W CULLERTON ST | Owned by City | - | RT-4 | 24 SOUTH LAWNDALE | Unverified | - | - |
| 16-24-303-010-0000 | 1925 S KEDZIE AVE | Owned by City | - | B3-2 | 24 NORTH LAWNDALE | Unverified | - | - |
| 16-23-419-022-0000 | 1908 S CHRISTIANA AVE | Owned by City | - | RT-4 | 24 NORTH LAWNDALE | Unverified | - | - |
| 16-23-422-023-0000 | 1902 S KEDZIE AVE | Owned by City | - | B3-2 | 24 NORTH LAWNDALE | Unverified | - | - |
| 16-23-421-021-0000 | 1900 S SAWYER AVE | Owned by City | - | RT-4 | 24 NORTH LAWNDALE | Unverified | - | - |
| 16-23-400-097-0000 | 3536 W OGDEN AVE | Owned by City | - | C1-2 | 24 NORTH LAWNDALE | Unverified | - | - |
| 16-24-304-020-0000 | 1900 S ALBANY AVE | Owned by City | - | RT-4 | 24 NORTH LAWNDALE | Verified | | 2/3/1998 - |
| 16-24-302-038-0000 | 1855 S TROY ST | Owned by City | - | RT-4 | 24 NORTH LAWNDALE | Verified | | 9/7/1977 - |
| 16-23-400-040-0000 16-23-400-038-0000 | 1845 S CENTRAL PARK AVE 1841 S CENTRAL PARK AVE | Owned by City Owned by City | - | RT-4 RT-4 | 24 NORTH LAWNDALE 24 NORTH LAWNDALE | Unverified Unverified | - | - |
| 16-23-413-033-0000 | 1832 S SAWYER AVE | Owned by City | _ | RT-4 | 24 NORTH LAWNDALE | Unverified | _ | - |
| 16-23-409-014-0000 | 1810 S TRUMBULL AVE | Owned by City | _ | RT-4 | 24 NORTH LAWNDALE | Verified | | 9/29/1982 - |
| 16-23-404-054-0000 | 3350 W OGDEN AVE | Owned by City | - | C1-2 | 24 NORTH LAWNDALE | Unverified | - | |
| 16-23-227-023-0000 | 1559 S CHRISTIANA AVE | Owned by City | - | B3-2 | 24 NORTH LAWNDALE | Unverified | - | - |
| 16-14-422-010-0000 | 3519 W FILLMORE ST | Owned by City | - | M1-2 | 24 NORTH LAWNDALE | Unverified | - | - |
| 16-14-422-015-0000 | 3542 W GRENSHAW ST | Owned by City | - | RT-4 | 24 NORTH LAWNDALE | Unverified | - | - |
| 16-24-103-024-0000 | 1320 S ALBANY AVE | Owned by City | - | RM-5 | 24 NORTH LAWNDALE | Unverified | - | - |
| 16-24-104-012-0000 | 3146 W 15TH ST | Owned by City | - | RM-5 | 24 NORTH LAWNDALE | Unverified | - | - |
| 16-24-104-014-0000 | 3142 W 15TH ST | Owned by City | - | RM-5 | 24 NORTH LAWNDALE | Unverified | - | - |
| 16-23-300-005-0000 | 3945 W 16TH ST | Owned by City | Υ | B3-2 | 24 NORTH LAWNDALE | Partially Verified | - | - |
| 16-24-301-005-0000 | 3151 W OGDEN AVE | Owned by City | - | B3-2 | 24 NORTH LAWNDALE | Unverified | - | Ē |
| 16-23-305-008-0000 | 1621 S RIDGEWAY AVE | Owned by City | - | RT-4 | 24 NORTH LAWNDALE | Unverified | - | - |
| 16-24-100-030-0000 | 1222 S TROY ST | Owned by City | - | RM-5 | 24 NORTH LAWNDALE | Verified | | 6/23/1998 - |
| 16-23-307-036-0000 | 1650 S CENTRAL PARK AVE | Owned by City | - | RT-4 | 24 NORTH LAWNDALE | Unverified | | - |
| | | | | | | | | |

| 16-24-101-025-0000 | 1255 S TROY ST | Owned by City - | RM-5 | 24 NORTH LAWNDALE | Unverified | - |
|-----------------------------------------------------------------------------------------------------------------------------------------------------------------------------------------------------------------------------------------------------------------|------------------------------------------------------------------------------------------------------------------------------------------------------------------------------------------------------------------------|-------------------------------------------------------------------------------------------------------------------------------------------------------------------------------------------------------------------|--------------------------------------------------------------------------------------|-------------------------------------------------------------------------------------------------------------------------------------------------------------------------------------------------------------------------------------------|---------------------------------------------------------------------------------------------------------------------------------------------|----------------------------|
| 16-24-102-025-0000 | 1320 S TROY ST | Owned by City - | RM-5 | 24 NORTH LAWNDALE | Unverified | - |
| 16-23-226-014-0000 | 1539 S HOMAN AVE | Owned by City - | RT-4 | 24 NORTH LAWNDALE | Partially Verified | - |
| 16-23-227-004-0000 16-23-229-003-0000 | 1511 S CHRISTIANA AVE 1509 S SAWYER AVE | Owned by City - | RT-4 RT-4 | 24 NORTH LAWNDALE 24 NORTH LAWNDALE | Partially Verified | - |
| | | Owned by City - Owned by City - | RT-4 | 24 NORTH LAWNDALE | Partially Verified Partially Verified | - |
| 16-23-226-001-0000 16-24-105-020-0000 | 1503 S HOMAN AVE 3140 W 15TH PL | Owned by City - Owned by City - | RM-5 | 24 NORTH LAWNDALE | Partially Verified | |
| 16-23-218-001-0000 | 3357 W DOUGLAS BLVD | Owned by City - | RT-4 | 24 NORTH LAWNDALE | Partially Verified | |
| 16-23-410-011-0000 | 3412 W OGDEN AVE | Owned by City - | C1-2 | 24 NORTH LAWNDALE | Verified Verified | 11/5/1996 - |
| 16-22-219-010-0000 | 1427 S KEELER AVE | Owned by City - | RT-4 | 24 NORTH LAWNDALE | Verified | 9/25/1996 - |
| 16-23-422-012-0000 | 1931 S SAWYER AVE | Owned by City - | RT-4 | 24 NORTH LAWNDALE | Partially Verified | |
| 16-23-400-091-0000 | 3556 W OGDEN AVE | Owned by City - | C1-2 | 24 NORTH LAWNDALE | Partially Verified | _ |
| 16-23-400-079-0000 | 1830 S DRAKE AVE | Owned by City - | RT-4 | 24 NORTH LAWNDALE | Partially Verified | - |
| 16-23-312-035-0000 | 1822 S RIDGEWAY AVE | Owned by City - | RT-4 | 24 NORTH LAWNDALE | Partially Verified | - |
| 16-23-404-059-0000 | 1607 S HOMAN AVE | Owned by City - | RT-4 | 24 NORTH LAWNDALE | Partially Verified | |
| 16-23-406-007-0000 | 1617 S SPAULDING AVE | Owned by City - | RT-4 | 24 NORTH LAWNDALE | Partially Verified | |
| 16-23-227-043-0000 | 1558 S SPAULDING AVE | Owned by City - | B3-2 | 24 NORTH LAWNDALE | Partially Verified | |
| 16-23-228-043-0000 | 1554 S SAWYER AVE | Owned by City - | B3-2 | 24 NORTH LAWNDALE | Partially Verified | - |
| 16-24-103-017-0000 | 1300 S ALBANY AVE | Owned by City - | RM-5 | 24 NORTH LAWNDALE | Verified | 10/15/2004 - |
| 16-23-221-010-0000 | 1425 S SAWYER AVE | Owned by City - | RT-4 | 24 NORTH LAWNDALE | Partially Verified | 5/3/1980 - |
| 16-13-312-037-0000 | 3118 W ARTHINGTON ST | Owned by City - | RT-4 | 24 EAST GARFIELD PARK | Unverified | |
| 16-14-309-021-0000 | 3952 W POLK ST | Owned by City - | B3-2 | 24 WEST GARFIELD PARK | Unverified | |
| 16-13-308-026-0000 | 3103 W LEXINGTON ST | Owned by City - | RT-4 | 24 EAST GARFIELD PARK | Unverified | - |
| 16-22-203-032-0000 | 1228 S KEELER AVE | Owned by City - | RT-4 | 24 NORTH LAWNDALE | Unverified | - |
| 16-15-415-012-0000 | 1018 S KILDARE AVE | Owned by City - | M2-2 | 24 NORTH LAWNDALE | Unverified | |
| 16-14-310-038-0000 | 744 S INDEPENDENCE BLVD | Owned by City - | RM-5 | 24 WEST GARFIELD PARK | Verified | 1/6/1999 - |
| 16-22-215-026-0000 16-14-313-044-0000 | 1316 S PULASKI RD 3908 W ARTHINGTON ST | Owned by City - Owned by City - | C1-2 RT-4 | 24 NORTH LAWNDALE 24 WEST GARFIELD PARK | Unverified Unverified | - |
| | | | | | Unverified | - |
| 16-24-103-022-0000 16-22-109-039-0000 | 1316 S ALBANY AVE 1446 S KENNETH AVE | Owned by City - Owned by City - | RM-5 RT-4 | 24 NORTH LAWNDALE 24 NORTH LAWNDALE | Unverified | - |
| 16-22-110-039-0000 | 1404 S KOSTNER AVE | Owned by City - | RT-4 | 24 NORTH LAWNDALE | Unverified | - |
| 16-22-115-034-0000 | 1544 S KILBOURN AVE | Owned by City - | RT-4 | 24 NORTH LAWNDALE | Unverified | |
| 16-22-413-027-0000 | 1812 S PULASKI RD | Owned by City - | C1-2 | 24 NORTH LAWNDALE | Unverified | |
| 16-22-420-036-0000 | 2004 S PULASKI RD | Owned by City - | B3-2 | 24 NORTH LAWNDALE | Unverified | |
| 16-22-206-008-0000 | 1221 S KARLOV AVE | Owned by City - | RT-4 | 24 NORTH LAWNDALE | Unverified | |
| 16-14-318-008-0000 | 3843 W ARTHINGTON ST | Owned by City - | RT-4 | 24 WEST GARFIELD PARK | Unverified | |
| 16-15-117-018-0000 | 4626 W VAN BUREN ST | Owned by City - | M1-2 | 24 AUSTIN | Unverified | |
| 16-15-117-020-0000 | 4622 W VAN BUREN ST | Owned by City - | M1-2 | 24 AUSTIN | Unverified | _ |
| 16-15-117-021-0000 | 4620 W VAN BUREN ST | Owned by City - | M1-2 | 24 AUSTIN | Unverified | _ |
| 16-15-117-023-0000 | 4612 W VAN BUREN ST | Owned by City - | RM-6 | 24 AUSTIN | Unverified | _ |
| 16-22-116-020-0000 | 1506 S KENNETH AVE | Owned by City - | RT-4 | 24 NORTH LAWNDALE | Unverified | _ |
| 16-14-404-027-0000 | 3540 W LEXINGTON ST | Owned by City - | RT-4 | 24 EAST GARFIELD PARK | Unverified | _ |
| 16-15-312-010-0000 | 4737 W ARTHINGTON ST | Owned by City - | M1-2 | 24 AUSTIN | Unverified | _ |
| 16-22-117-030-0000 | 1536 S KOSTNER AVE | Owned by City - | RT-4 | 24 NORTH LAWNDALE | Unverified | - |
| 16-14-407-005-0000 | 3247 W FLOURNOY ST | Owned by City - | RT-4 | 24 EAST GARFIELD PARK | Unverified | |
| 16-23-420-021-0000 | 1959 S CHRISTIANA AVE | Owned by City - | RT-4 | 24 NORTH LAWNDALE | Unverified | |
| 16-24-300-001-0000 | 1603 S KEDZIE AVE | Owned by City - | B1-1 | 24 NORTH LAWNDALE | Unverified | |
| 16-24-105-022-0000 | 3134 W 15TH PL | Owned by City - | RM-5 | 24 NORTH LAWNDALE | Unverified | |
| 16-14-403-037-0000 | 3208 W FLOURNOY ST | Owned by City - | B3-2 | 24 EAST GARFIELD PARK | Verified | 6/30/1971 - |
| 16-15-422-041-0000 | 1122 S KEELER AVE | Owned by City - | RT-4 | 24 NORTH LAWNDALE | Verified | 2/14/1975 - |
| 16-22-223-023-0000 | 1518 S KOLIN AVE | Owned by City - | RT-4 | 24 NORTH LAWNDALE | Unverified | - |
| 16-14-303-003-0000 | 617 S INDEPENDENCE BLVD | Owned by City - | B3-3 | 24 EAST GARFIELD PARK | Unverified | - |
| 16-22-225-025-0000 | 1522 S TRIPP AVE | Owned by City - | RT-4 | 24 NORTH LAWNDALE | Unverified | - |
| 16-14-426-021-0000 | 3558 W ROOSEVELT RD | Owned by City - | M1-1 | 24 NORTH LAWNDALE | Unverified | |
| 16-14-426-022-0000 | 3554 W ROOSEVELT RD | Owned by City - | M1-1 | 24 NORTH LAWNDALE | Unverified | |
| 16-23-313-004-0000 | 1811 S RIDGEWAY AVE | Owned by City - | RT-4 | 24 NORTH LAWNDALE | Unverified | |
| 16-23-129-035-0000 | 1540 S CENTRAL PARK AVE | Owned by City - | RT-4 | 24 NORTH LAWNDALE | Unverified | |
| 16-23-321-031-0000 | 1930 S RIDGEWAY AVE | Owned by City - | RT-4 | 24 NORTH LAWNDALE | Unverified | |
| 16-23-420-038-0000 | 1946 S SPAULDING AVE | Owned by City - | RT-4 | 24 NORTH LAWNDALE | Unverified | |
| 16-23-316-004-0000 | 1909 S PULASKI RD | Owned by City - | B3-2 | 24 NORTH LAWNDALE | Unverified | - |
| 16-24-304-028-0000 | 1930 S ALBANY AVE | Owned by City - | RT-4 | 24 NORTH LAWNDALE | Verified | 10/18/1976 - |
| 16-23-421-023-0000 | 1904 S SAWYER AVE | Owned by City - | RT-4 | 24 NORTH LAWNDALE | Verified Unverified | 8/5/1986 - |
| 16-23-422-024-0000 | 1906 S KEDZIE AVE | Owned by City - | B3-2 | 24 NORTH LAWNDALE | Unverified | - |
| 16-23-311-043-0000 16-23-408-040-0000 | 1848 S HAMLIN AVE 3516 W OGDEN AVE | Owned by City - Owned by City - | RT-4 C1-2 | 24 NORTH LAWNDALE 24 NORTH LAWNDALE | Unverified | - |
| 16-23-309-006-0000 | 1815 S HARDING AVE | | RT-4 | 24 NORTH LAWNDALE | Unverified | - |
| 16-23-406-027-0000 | 3262 W OGDEN AVE | Owned by City - Owned by City - | C1-2 | 24 NORTH LAWNDALE | Unverified | - |
| 16-23-406-029-0000 | 3254 W OGDEN AVE | | C1-2 | 24 NORTH LAWNDALE | Unverified | - |
| 16-23-406-033-0000 | 3244 W OGDEN AVE | Owned by City - Owned by City - | C1-2 C1-2 | 24 NORTH LAWNDALE | Unverified | - |
| 16-23-406-008-0000 | 1621 S SPAULDING AVE | Owned by City - | RT-4 | 24 NORTH LAWNDALE | Unverified | |
| 16-23-406-019-0000 | 1608 S SAWYER AVE | Owned by City - | RT-4 | 24 NORTH LAWNDALE | Unverified | |
| 16-23-229-022-0000 | 1559 S SAWYER AVE | Owned by City - | B3-2 | 24 NORTH LAWNDALE | Unverified | _ |
| 16-23-226-018-0000 | 1549 S HOMAN AVE | Owned by City - | RT-4 | 24 NORTH LAWNDALE | Unverified | _ |
| 16-14-422-003-0000 | 1113 S CENTRAL PARK AVE | Owned by City - | RT-4 | 24 NORTH LAWNDALE | Unverified | - |
| 16-15-425-014-0000 | 4326 W ROOSEVELT RD | Owned by City - | PD 1352 | 24 NORTH LAWNDALE | Unverified | _ |
| 16-15-415-017-0000 | 1133 S KOSTNER AVE | Owned by City - | PD 1352 | 24 NORTH LAWNDALE | Unverified | - |
| 16-15-416-026-0000 | 4218 W TAYLOR ST | Owned by City - | M1-2 | 24 WEST GARFIELD PARK | Unverified | - |
| 16-15-417-037-0000 | 4114 W TAYLOR ST | Owned by City - | M1-1 | 24 WEST GARFIELD PARK | Unverified | |
| 16-15-422-014-0000 | 4225 W FILLMORE ST | Owned by City - | RT-4 | 24 NORTH LAWNDALE | Unverified | - |
| 16-23-125-006-0000 | 1519 S AVERS AVE | Owned by City - | RT-4 | 24 NORTH LAWNDALE | Unverified | |
| 16-23-220-013-0000 | 1429 S SPAULDING AVE | Owned by City - | RT-4 | 24 NORTH LAWNDALE | Unverified | - |
| 16-23-304-017-0000 | 1649 S HAMLIN AVE | Owned by City - | RT-4 | 24 NORTH LAWNDALE | Unverified | - |
| 16-23-304-024-0000 | 1610 S RIDGEWAY AVE | Owned by City - | RT-4 | 24 NORTH LAWNDALE | Unverified | |
| 16-24-101-018-0000 | 1229 S TROY ST | Owned by City - | RM-5 | 24 NORTH LAWNDALE | Verified | 6/8/1987 - |
| 16-23-106-003-0000 | 3621 W ROOSEVELT RD | Owned by City - | B3-2 | 24 NORTH LAWNDALE | Unverified | - |
| | 1435 S AVERS AVE | Owned by City - | RT-4 | 24 NORTH LAWNDALE | Unverified | - |
| 16-23-117-012-0000 | | Owned by City - | RT-4 | 24 NORTH LAWNDALE | Unverified | = |
| 16-23-121-026-0000 | 1432 S CENTRAL PARK AVE | | RM-5 | 24 NORTH LAWNDALE | Unverified | - |
| 16-23-121-026-0000 16-24-101-039-0000 | 1248 S ALBANY AVE | Owned by City - | | | | |
| 16-23-121-026-0000 16-24-101-039-0000 16-23-214-006-0000 | 1248 S ALBANY AVE 1417 S CENTRAL PARK AVE | Owned by City - | RT-4 | 24 NORTH LAWNDALE | Unverified | - |
| 16-23-121-026-0000 16-24-101-039-0000 16-23-214-006-0000 16-23-214-010-0000 | 1248 S ALBANY AVE 1417 S CENTRAL PARK AVE 1429 S CENTRAL PARK AVE | Owned by City - Owned by City - | RT-4 RT-4 | 24 NORTH LAWNDALE | Unverified | - |
| 16-23-121-026-0000 16-24-101-039-0000 16-23-214-006-0000 16-23-214-010-0000 16-23-107-005-0000 | 1248 S ALBANY AVE 1417 S CENTRAL PARK AVE 1429 S CENTRAL PARK AVE 1323 S PULASKI RD | Owned by City - Owned by City - Owned by City - | RT-4 RT-4 RT-4 | 24 NORTH LAWNDALE 24 NORTH LAWNDALE | Unverified Unverified | |
| 16-23-121-026-0000 16-24-101-039-0000 16-23-214-006-0000 16-23-214-010-0000 16-23-107-005-0000 16-23-108-026-0000 | 1248 S ALBANY AVE 1417 S CENTRAL PARK AVE 1429 S CENTRAL PARK AVE 1323 S PULASKI RD 1330 S SPRINGFIELD AVE | Owned by City - Owned by City - Owned by City - Owned by City - | RT-4 RT-4 RT-4 RT-4 | 24 NORTH LAWNDALE 24 NORTH LAWNDALE 24 NORTH LAWNDALE | Unverified Unverified Unverified | |
| 16-23-121-026-0000 16-24-101-039-0000 16-23-214-09-0000 16-23-214-010-0000 16-23-107-005-0000 16-23-108-026-0000 16-23-221-029-0000 | 1248 S ALBANY AVE 1417 S CENTRAL PARK AVE 1429 S CENTRAL PARK AVE 1323 S PULASKI RD 1330 S SPRINGFIELD AVE 1438 S KEDZIE AVE | Owned by City - | RT-4 RT-4 RT-4 RT-4 B3-2 | 24 NORTH LAWNDALE 24 NORTH LAWNDALE 24 NORTH LAWNDALE 24 NORTH LAWNDALE | Unverified Unverified Unverified Partially Verified | |
| 16-23-121-026-0000 16-24-101-039-0000 16-23-214-006-0000 16-23-214-010-0000 16-23-107-005-0000 16-23-2108-026-0000 16-23-221-029-0000 16-23-221-029-0000 | 1248 S ALBANY AVE 1417 S CENTRAL PARK AVE 1429 S CENTRAL PARK AVE 1323 S PULASKI RD 1330 S SPRINGFIELD AVE 1438 S KEDZIE AVE 1436 S SPAULDING AVE | Owned by City - | RT-4 RT-4 RT-4 RT-4 B3-2 RT-4 | 24 NORTH LAWNDALE | Unverified Unverified Unverified Partially Verified Partially Verified | |
| 16-23-121-026-0000 16-24-101-039-0000 16-23-214-006-0000 16-23-214-010-0000 16-23-108-026-0000 16-23-108-026-0000 16-23-221-029-0000 16-23-221-015-0000 | 1248 S ALBANY AVE 1417 S CENTRAL PARK AVE 1429 S CENTRAL PARK AVE 1323 S PULASKI RD 1330 S SPRINGFIELD AVE 1438 S KEDZIE AVE 1436 S SPAULDING AVE 1437 S SAWYER AVE | Owned by City | RT-4 RT-4 RT-4 RT-4 B3-2 RT-4 RT-4 | 24 NORTH LAWNDALE | Unverified Unverified Unverified Partially Verified Partially Verified Partially Verified | |
| 16-23-121-026-0000 16-24-101-039-0000 16-23-214-006-0000 16-23-214-010-0000 16-23-107-005-0000 16-23-108-026-0000 16-23-221-029-0000 16-23-219-028-0000 16-23-219-028-0000 16-23-219-038-0000 16-23-219-038-0000 | 1248 S ALBANY AVE 1417 S CENTRAL PARK AVE 1429 S CENTRAL PARK AVE 1323 S PULASKI RD 1330 S SPRINGFIELD AVE 1438 S KEDZIE AVE 1436 S SPAULDING AVE 1437 S SAWYER AVE 1310 S ALBANY AVE | Owned by City - | RT-4 RT-4 RT-4 RT-4 B3-2 RT-4 RT-4 | 24 NORTH LAWNDALE | Unverified Unverified Unverified Partially Verified Partially Verified Partially Verified Partially Verified | |
| 16-23-121-026-0000 16-24-101-039-0000 16-23-214-006-0000 16-23-214-010-0000 16-23-108-026-0000 16-23-210-029-0000 16-23-221-015-0000 16-23-221-015-0000 16-24-103-020-0000 16-24-101-014-0000 | 1248 S ALBANY AVE 1417 S CENTRAL PARK AVE 1429 S CENTRAL PARK AVE 1323 S PULASKI RD 1330 S SPRINGFIELD AVE 1438 S KEDZIE AVE 1436 S SPAULDING AVE 1437 S SAWYER AVE 1310 S ALBANY AVE 1225 S TROY ST | Owned by City | RT-4 RT-4 RT-4 RT-4 B3-2 RT-4 RT-4 RM-5 | 24 NORTH LAWNDALE | Unverified Unverified Unverified Partially Verified Partially Verified Partially Verified Partially Verified Verified | |
| 16-23-121-026-0000 16-24-101-039-0000 16-23-214-006-0000 16-23-214-010-0000 16-23-108-026-0000 16-23-108-026-0000 16-23-221-029-0000 16-23-221-015-0000 16-23-221-015-0000 16-24-103-020-0000 16-24-103-020-0000 16-24-103-020-0000 16-24-103-020-0000 | 1248 S ALBANY AVE 1417 S CENTRAL PARK AVE 1429 S CENTRAL PARK AVE 1323 S PULASKI RD 1330 S SPRINGFIELD AVE 1438 S KEDZIE AVE 1436 S SPAULDING AVE 1437 S SAWYER AVE 1310 S ALBANY AVE 1225 S TROY ST 1310 S PULASKI RD | Owned by City | RT-4 RT-4 RT-4 RT-4 B3-2 RT-4 RT-4 RM-5 RM-5 C1-2 | 24 NORTH LAWNDALE | Unverified Unverified Unverified Partially Verified Partially Verified Partially Verified Verified Verified Verified | |
| 16-23-121-026-0000 16-24-101-039-0000 16-23-214-006-0000 16-23-214-010-0000 16-23-107-005-0000 16-23-107-005-0000 16-23-219-005-0000 16-23-219-028-0000 16-23-219-028-0000 16-24-103-00000 16-24-103-00000 16-24-103-00000 16-22-18-026-0000 16-22-218-026-0000 | 1248 S ALBANY AVE 1417 S CENTRAL PARK AVE 1429 S CENTRAL PARK AVE 1323 S PULASKI RD 1330 S SPRINGFIELD AVE 1438 S KEDZIE AVE 1436 S SPAULDING AVE 1437 S SAWYER AVE 1210 S ALBANY AVE 1225 S TROY ST 1310 S PULASKI RD | Owned by City | RT-4 RT-4 RT-4 RT-4 B3-2 RT-4 RT-4 RM-5 | 24 NORTH LAWNDALE | Unverified Unverified Unverified Partially Verified Partially Verified Partially Verified Partially Verified Verified Unverified Unverified | 3/30/1978 - 3/14/2006 - |
| 16-23-121-026-0000 16-24-101-039-0000 16-23-214-006-0000 16-23-214-010-0000 16-23-108-026-0000 16-23-108-026-0000 16-23-221-029-0000 16-23-221-015-0000 16-23-221-015-0000 16-24-103-020-0000 16-24-103-020-0000 16-24-103-020-0000 16-24-103-020-0000 | 1248 S ALBANY AVE 1417 S CENTRAL PARK AVE 1429 S CENTRAL PARK AVE 1323 S PULASKI RD 1330 S SPRINGFIELD AVE 1438 S KEDZIE AVE 1436 S SPAULDING AVE 1437 S SAWYER AVE 1310 S ALBANY AVE 1225 S TROY ST 1310 S PULASKI RD | Owned by City | RT-4 RT-4 RT-4 RT-4 B3-2 RT-4 RT-4 RM-5 RM-5 C1-2 RT-4 | 24 NORTH LAWNDALE | Unverified Unverified Unverified Partially Verified Partially Verified Partially Verified Verified Verified Verified | |

| 16-23-422-008-0000 | 1921 S SAWYER AVE | Owned by City | - | RT-4 | 24 NORTH LAWNDALE | Partially Verified | - |
|------------------------------------------|------------------------------------------------|--------------------------------|---|--------------|--------------------------------------------|------------------------------------------|--------------|
| 16-23-424-009-0000 | 2121 S TRUMBULL AVE | Owned by City | - | RT-4 | 24 SOUTH LAWNDALE | Partially Verified | - |
| 16-23-412-013-0000 | 1835 S CHRISTIANA AVE | Owned by City | - | RT-4 | 24 NORTH LAWNDALE | Partially Verified | - |
| 16-23-400-041-0000 16-23-311-002-0000 | 1849 S CENTRAL PARK AVE 1807 S AVERS AVE | Owned by City Owned by City | - | RT-4 RT-4 | 24 NORTH LAWNDALE 24 NORTH LAWNDALE | Partially Verified | - |
| | | | - | RT-4 | | Partially Verified | 11/9/1989 - |
| 16-22-204-032-0000 16-13-316-030-0000 | 1238 S KEDVALE AVE 3138 W TAYLOR ST | Owned by City Owned by City | - | C1-2 | 24 NORTH LAWNDALE 24 EAST GARFIELD PARK | Verified Unverified | 11/3/1305 |
| 16-15-400-025-0000 | 4326 W FLOURNOY ST | Owned by City | - | RS-3 | 24 WEST GARFIELD PARK | Unverified | |
| 16-15-409-002-0000 | 4219 W FIFTH AVE | Owned by City | - | RT-4 | 24 WEST GARFIELD PARK | Unverified | |
| 16-22-202-007-0000 | 4243 W ROOSEVELT RD | | - | C1-2 | 24 NORTH LAWNDALE | Unverified | - |
| 16-22-202-007-0000 | 1356 S KEELER AVE | Owned by City Owned by City | - | RT-4 | 24 NORTH LAWNDALE 24 NORTH LAWNDALE | Unverified | - |
| 16-22-211-044-0000 | 1358 S KEELER AVE | Owned by City | | RT-4 | 24 NORTH LAWNDALE | Unverified | |
| 16-14-324-039-0000 | 1104 S INDEPENDENCE BLVD | Owned by City | | RT-4 | 24 NORTH LAWNDALE | Unverified | |
| 16-22-109-017-0000 | 1445 S KILBOURN AVE | Owned by City | - | RT-4 | 24 NORTH LAWNDALE | Unverified | |
| 16-22-109-018-0000 | 1449 S KILBOURN AVE | Owned by City | | RT-4 | 24 NORTH LAWNDALE | Unverified | |
| 16-14-328-041-0000 | 3712 W ROOSEVELT RD | Owned by City | | C1-2 | 24 NORTH LAWNDALE | Unverified | |
| 16-24-102-024-0000 | 1316 S TROY ST | Owned by City | | RM-5 | 24 NORTH LAWNDALE | Unverified | |
| 16-24-100-020-0000 | 1243 S KEDZIE AVE | Owned by City | _ | B3-3 | 24 NORTH LAWNDALE | Unverified | |
| 16-22-115-028-0000 | 1530 S KILBOURN AVE | Owned by City | | RT-4 | 24 NORTH LAWNDALE | Unverified | |
| 16-23-100-008-0000 | 3939 W ROOSEVELT RD | Owned by City | | B3-2 | 24 NORTH LAWNDALE | Unverified | |
| 16-14-320-020-0000 | 1012 S INDEPENDENCE BLVD | Owned by City | | B1-1 | 24 NORTH LAWNDALE | Unverified | |
| 16-14-401-018-0000 | 3401 W HARRISON ST | Owned by City | _ | M1-3 | 24 EAST GARFIELD PARK | Unverified | |
| 16-15-310-039-0000 | 4710 W ARTHINGTON ST | Owned by City | _ | M1-2 | 24 AUSTIN | Unverified | |
| 16-15-312-038-0000 | 917 S CICERO AVE | Owned by City | - | M1-2 | 24 AUSTIN | Unverified | _ |
| 16-23-103-003-0000 | 3819 W ROOSEVELT RD | Owned by City | - | B3-2 | 24 NORTH LAWNDALE | Unverified | _ |
| 16-23-103-012-0000 | 1237 S AVERS AVE | Owned by City | - | RT-4 | 24 NORTH LAWNDALE | Unverified | _ |
| 16-23-103-031-0000 | 1248 S INDEPENDENCE BLVD | Owned by City | - | RT-4 | 24 NORTH LAWNDALE | Unverified | _ |
| 16-23-101-043-0000 | 1254 S SPRINGFIELD AVE | Owned by City | - | RT-4 | 24 NORTH LAWNDALE | Verified | 11/1/1991 - |
| 16-13-325-029-0000 | 1128 S ALBANY AVE | Owned by City | - | RT-4 | 24 NORTH LAWNDALE | Partially Verified | 8/23/1977 - |
| 16-24-303-002-0000 | 1903 S KEDZIE AVE | Owned by City | - | B3-2 | 24 NORTH LAWNDALE | Verified | 6/26/2002 - |
| 16-24-106-030-0000 | 3122 W 16TH ST | Owned by City | - | RM-5 | 24 NORTH LAWNDALE | Unverified | - |
| 16-23-228-001-0000 | 1501 S SPAULDING AVE | Owned by City | - | RT-4 | 24 NORTH LAWNDALE | Unverified | - |
| 16-22-211-024-0000 | 1302 S KEELER AVE | Owned by City | - | C1-2 | 24 NORTH LAWNDALE | Verified | 7/17/2003 - |
| 16-22-221-019-0000 | 1449 S KARLOV AVE | Owned by City | - | RT-4 | 24 NORTH LAWNDALE | Unverified | - |
| 16-22-224-012-0000 | 1533 S KOLIN AVE | Owned by City | _ | RT-4 | 24 NORTH LAWNDALE | Unverified | _ |
| 16-23-314-057-0000 | 1854 S MILLARD AVE | Owned by City | _ | RT-4 | 24 NORTH LAWNDALE | Unverified | _ |
| 16-23-216-013-0000 | 1443 S ST LOUIS AVE | Owned by City | - | RT-4 | 24 NORTH LAWNDALE | Verified | 8/20/1992 - |
| 16-23-312-037-0000 | 1828 S RIDGEWAY AVE | Owned by City | _ | RT-4 | 24 NORTH LAWNDALE | Unverified | |
| 16-15-311-024-0000 | 4711 W ARTHINGTON ST | Owned by City | _ | M1-2 | 24 AUSTIN | Verified | 5/18/2000 - |
| 16-23-317-003-0000 | 2107 S PULASKI RD | Owned by City | _ | B3-2 | 24 NORTH LAWNDALE | Unverified | |
| 16-24-303-020-0000 | 1957 S KEDZIE AVE | Owned by City | _ | B3-2 | 24 NORTH LAWNDALE | Unverified | |
| 16-24-309-016-0000 | 3023 W CULLERTON ST | Owned by City | _ | RT-4 | 24 SOUTH LAWNDALE | Unverified | |
| 16-24-304-012-0000 | 1925 S TROY ST | Owned by City | _ | RT-4 | 24 NORTH LAWNDALE | Verified | 11/14/1986 - |
| 16-24-303-011-0000 | 1929 S KEDZIE AVE | Owned by City | | B3-2 | 24 NORTH LAWNDALE | Unverified | 11/14/1500 |
| 16-24-304-024-0000 | 1914 S ALBANY AVE | Owned by City | - | RT-4 | 24 NORTH LAWNDALE | Verified | 11/18/2004 - |
| 16-23-315-012-0000 | 1835 S MILLARD AVE | Owned by City | - | RT-4 | 24 NORTH LAWNDALE | Unverified | 11/18/2004 - |
| | 1809 S RIDGEWAY AVE | | - | RT-4 | 24 NORTH LAWNDALE | Unverified | |
| 16-23-313-003-0000 16-23-400-027-0000 | 1809 S CENTRAL PARK AVE | Owned by City | - | RT-4 | 24 NORTH LAWNDALE 24 NORTH LAWNDALE | Verified | |
| 16-23-400-027-0000 | 1801 S HARDING AVE | Owned by City | - | RT-4 | 24 NORTH LAWNDALE 24 NORTH LAWNDALE | Unverified | 7/21/1980 - |
| | | Owned by City | - | | | | - |
| 16-23-406-031-0000 | 3250 W OGDEN AVE | Owned by City | - | C1-2 | 24 NORTH LAWNDALE | Unverified | - |
| 16-24-300-002-0000 | 1609 S KEDZIE AVE | Owned by City | - | B1-1 | 24 NORTH LAWNDALE | Unverified | - |
| 16-23-227-040-0000 | 1550 S SPAULDING AVE | Owned by City | - | RT-4 | 24 NORTH LAWNDALE | Unverified | - |
| 16-23-228-020-0000 | 1551 S SPAULDING AVE | Owned by City | - | RT-4 | 24 NORTH LAWNDALE | Unverified | - |
| 16-15-425-001-0000 | 1137 S KOSTNER AVE | Owned by City | - | PD 1352 | 24 NORTH LAWNDALE | Unverified | - |
| 16-23-125-005-0000 | 1515 S AVERS AVE | Owned by City | - | RT-4 | 24 NORTH LAWNDALE | Unverified | - |
| 16-24-104-015-0000 | 3138 W 15TH ST | Owned by City | - | RM-5 | 24 NORTH LAWNDALE | Unverified | - |
| 16-23-301-020-0000 | 1649 S HARDING AVE | Owned by City | - | RT-4 | 24 NORTH LAWNDALE | Unverified | - |
| 16-23-224-038-0000 | 1548 S TRUMBULL AVE | Owned by City | - | RT-4 | 24 NORTH LAWNDALE | Unverified | - |
| 16-23-115-011-0000 | 1421 S HARDING AVE | Owned by City | - | RT-4 | 24 NORTH LAWNDALE | Unverified | - |
| 16-23-305-010-0000 | 1627 S RIDGEWAY AVE | Owned by City | - | RT-4 | 24 NORTH LAWNDALE | Unverified | - |
| 16-23-120-008-0000 16-23-121-027-0000 | 3635 W DOUGLAS BLVD 1434 S CENTRAL PARK AVE | Owned by City | - | RT-4 RT-4 | 24 NORTH LAWNDALE 24 NORTH LAWNDALE | Unverified Unverified | - |
| | | Owned by City | - | RT-4 | 24 NORTH LAWNDALE | Unverified | |
| 16-23-214-021-0000 | 1426 S DRAKE AVE | Owned by City | - | B3-3 | | | - |
| 16-24-102-005-0000 | 1311 S KEDZIE AVE | Owned by City | - | RT-4 | 24 NORTH LAWNDALE | Unverified Unverified | - |
| 16-23-217-006-0000 | 1425 S TRUMBULL AVE 4652 W FLOURNOY ST | Owned by City | - | M1-2 | 24 NORTH LAWNDALE | Verified | 8/11/1992 - |
| 16-15-301-020-0000 | | Owned by City | - | | 24 AUSTIN | Partially Verified | 8/11/1992 - |
| 16-23-227-009-0000 | 1525 S CHRISTIANA AVE | Owned by City | - | RT-4 | 24 NORTH LAWNDALE | , | - |
| 16-23-227-003-0000 | 1509 S CHRISTIANA AVE | Owned by City | - | RT-4 | 24 NORTH LAWNDALE | Partially Verified | - |
| 16-23-227-002-0000 | 1507 S CHRISTIANA AVE 1444 S SAWYER AVE | Owned by City | - | RT-4 | 24 NORTH LAWNDALE 24 NORTH LAWNDALE | Partially Verified | - |
| 16-23-220-027-0000 | | Owned by City | - | RT-4 | | Partially Verified | - |
| 16-23-221-009-0000 16-23-211-028-0000 | 1421 S SAWYER AVE 3314 W DOUGLAS BLVD | Owned by City | - | RT-4 RT-4 | 24 NORTH LAWNDALE 24 NORTH LAWNDALE | Partially Verified Partially Verified | - |
| 16-23-211-028-0000 16-24-102-009-0000 | 1321 S KEDZIE AVE | Owned by City Owned by City | - | R1-4 B3-3 | 24 NORTH LAWNDALE 24 NORTH LAWNDALE | Partially Verified | - |
| 16-24-102-009-0000 16-22-221-009-0000 | 1321 S KEDZIE AVE 1419 S KARLOV AVE | Owned by City Owned by City | - | B3-3 RT-4 | 24 NORTH LAWNDALE 24 NORTH LAWNDALE | Partially Verified Partially Verified | 10/26/1970 - |
| 16-22-221-009-0000 | 1925 S HARDING AVE | Owned by City Owned by City | - | RT-4 | 24 NORTH LAWNDALE 24 NORTH LAWNDALE | Partially Verified | 10/20/19/0 - |
| 16-23-426-008-0000 | 2119 S CHRISTIANA AVE | Owned by City | - | RT-4 | 24 SOUTH LAWNDALE | Partially Verified | - |
| 16-23-419-021-0000 | 1906 S CHRISTIANA AVE | Owned by City | - | RT-4 | 24 NORTH LAWNDALE | Partially Verified | |
| 16-23-408-044-0000 | 3506 W OGDEN AVE | Owned by City | _ | C1-2 | 24 NORTH LAWNDALE | Partially Verified | - |
| 16-23-309-008-0000 | 1819 S HARDING AVE | Owned by City | - | RT-4 | 24 NORTH LAWNDALE | Partially Verified | |
| 16-23-308-021-0000 | 1802 S HARDING AVE | Owned by City | - | RT-4 | 24 NORTH LAWNDALE | Partially Verified | |
| 16-23-404-027-0000 | 1801 S HOMAN AVE | | - | RT-4 | 24 NORTH LAWNDALE | Partially Verified | |
| 16-23-404-027-0000 | 3319 W LEXINGTON ST | Owned by City Owned by City | _ | RT-4 | 24 EAST GARFIELD PARK | Partially Verified | 11/8/1973 - |
| 16-14-410-017-0000 | 3350 W POLK ST | | | PD 535 | 24 EAST GARFIELD PARK | Verified | 8/20/2009 - |
| 16-22-213-012-0000 | 1328 S KARLOV AVE | Owned by City Owned by City | _ | RT-4 | 24 NORTH LAWNDALE | Unverified | 0/20/2009 - |
| 16-22-213-012-0000 | 3840 W ROOSEVELT RD | Owned by City | - | C1-2 | 24 NORTH LAWNDALE | Unverified | |
| 16-14-328-051-0000 | 3636 W ROOSEVELT RD | Owned by City | _ | C1-2 C1-2 | 24 NORTH LAWNDALE 24 NORTH LAWNDALE | Unverified | - |
| 16-23-213-015-0000 | 1312 S KEDZIE AVE | Owned by City | _ | B3-3 | 24 NORTH LAWNDALE 24 NORTH LAWNDALE | Unverified | - |
| 16-22-109-030-0000 | 1416 S KENNETH AVE | Owned by City | _ | RT-4 | 24 NORTH LAWNDALE | Unverified | - |
| 16-22-110-030-0000 | 1400 S KOSTNER AVE | Owned by City | - | RT-4 | 24 NORTH LAWNDALE | Unverified | - |
| 16-22-110-022-0000 | 1440 S KOSTNER AVE | Owned by City | - | RT-4 | 24 NORTH LAWNDALE | Unverified | - |
| 16-22-208-017-0000 | 1343 S KOSTNER AVE | Owned by City Owned by City | - | RT-4 | 24 NORTH LAWNDALE 24 NORTH LAWNDALE | Unverified | - |
| 16-22-208-017-0000 | 4624 W VAN BUREN ST | Owned by City | - | M1-2 | 24 AUSTIN | Unverified | - |
| 16-14-401-042-0000 | 610 S HOMAN AVE | Owned by City Owned by City | - | M1-3 | 24 EAST GARFIELD PARK | Unverified | - |
| 16-22-229-033-0000 | 1540 S KOMENSKY AVE | Owned by City | _ | RT-4 | 24 NORTH LAWNDALE | Unverified | - |
| 16-22-400-014-0000 | 4319 W 16TH ST | Owned by City | _ | C1-2 | 24 NORTH LAWNDALE | Unverified | - |
| 16-22-400-014-0000 | 4313 W 16TH ST | Owned by City | _ | C1-2 C1-2 | 24 NORTH LAWNDALE | Unverified | - |
| 16-22-117-031-0000 | 1538 S KOSTNER AVE | Owned by City | - | RT-4 | 24 NORTH LAWNDALE | Unverified | - |
| 16-22-117-031-0000 | 4408 W 16TH ST | Owned by City | _ | B3-1 | 24 NORTH LAWNDALE | Unverified | - |
| 16-22-117-040-0000 | 4732 W FIFTH AVE | Owned by City | _ | M1-2 | 24 AUSTIN | Unverified | - |
| 16-15-312-029-0000 | 4732 W FIFTH AVE 4728 W FIFTH AVE | Owned by City | _ | M1-2 | 24 AUSTIN 24 AUSTIN | Unverified | - |
| 16-13-304-011-0000 | 3135 W FLOURNOY ST | Owned by City | - | RT-4 | 24 EAST GARFIELD PARK | Unverified | - |
| | | ,, | | | | | |

| 16-14-323-013-0000 16-14-410-036-0000 | | Occurred by Chris | RT-4 | 24 NORTH LAWRENCE | Unverified | |
|--------------------------------------------------------------------------------------------------------------------------------------------------------------------------------------------------------------------------------------------------------------------------------------------------------------------------------------------------------------------------------------------------------------------------------------------------------------------------------------------------------------------------------------------------------------------------------------------------------------------------------------------------------------------------------------------------------------------------------------------------------------------------------------------------------------------------------------------------------------------------------------------------------------------------------------------------------------------------------------------------------------------------------------------------------------------------------------------------------------------------------------------------------------------------------------------------------------------------------------------------------------------------------------------------------------------------------------------------------------------------------------------------------------------------------------------------------------------------------------------------------------------------------------------------------------------------------------------------------------------------------------------------------------------------------------------------------------------------------------------------------------------------|--------------------------------------------------------------------------------------------------------------------------------------------------------------------------------------------------------------------------------------------------------------------------------------------------------------------------------------------------------------------------------------------------------------------------------------------------------------------------------------------------------------------------------------------------------------------------------------------------------------------------------------------------------------------------------------------------------------------------------------------------------------------------------------------------------------------------------------------------------------------------------------------------------------------------------------------------------------------------------------------------------------------------------------------------------------------------------------------------------------------------------------------------------------------------------------------------------------------------------------------------------------------------------------------------------------------------------------------------------------------------------------------------------------------------------------------------------------------------------------------------------------------------------------------------------------------------------------------------------------------------------------------------------------------------------------------------------------------------------------------------------------------------------------------------|---------------------------------------------------------------------------------------------------------------------------------------------------------------------------------------------------------------------------------------------------------------------------------------------------------------------------------------------------------------------------------------------------------------------------------------------------------------------------------------------------------------------------------------------------------------------------------------------------------------------------------------------------------------------------------------------------------------------------------------------------------------------------------------------------------------------------------------------------------------------------------------------------------------------------------------------------------------------------------------------------------------------------------------------------------------------------------------------------------------------------------------------------------------------------------------------------------------------------------------|----------------------------------------------------------------------------------------------------------------------------------------------------------------------------------------------------|--------------------------------------------------------------------------------------------------------------------------------------------------------------------------------------------------------------------------------------------------------------------------------------------------------------------------------------------------------------------------------------------------------------------------------------------------------------------------------------------------------------------------------------------------------------------------------------------------------------------------------------------------------------------------------------------------------------------------------------------------------------------------------------------------------------------------------------------------------------------------------------------------------------------------------------------------------------------------------------------------------------------------------------------------------------------------------------------------------------------------------------------------------------------------------------------------------------------------------------------------------------------------------------------------------------------------------------------------------------------------------------------------------------------------------------------------------------------------------------------------------------------------------------------------------------------------------------------------------------------------------------------------------------------------------------------------------------------------------------------------------------------------------------------------------------------------------------------------------------------------------------------------------------------------------------------------------------------------------------------------------------------------------------------------------------------------------------------------------------------------------|-------------------------------------------------------------------------------------------------------------------------------------------------------------------------------------------------------------------------------------------------------------------------------------------------------------------------------------------------------------------------------------------------------------------------------------------------------------------------------------------------------------------------------------------------------------------------------------------------------------------------------------------------------------------------------------------------------------------------------------------------------------------------------------------------------------------------------------------------------------|---------------------------------------------------------------------------|
| | 3941 W FILLMORE ST 3356 W POLK ST | Owned by City - | | 24 NORTH LAWNDALE 24 EAST GARFIELD PARK | Verified | 8/20/2009 - |
| 46 45 400 047 0000 | | Owned by City - | PD 535 | | | |
| 16-15-409-017-0000 | 814 S KEELER AVE | Owned by City - | RS-3 | 24 WEST GARFIELD PARK | Verified | 1/20/1982 - |
| 16-24-106-012-0000 | 3145 W 15TH PL | Owned by City - | RM-5 | 24 NORTH LAWNDALE | Unverified | - |
| 16-24-105-037-0000 | 1520 S ALBANY AVE | Owned by City - | RM-5 | 24 NORTH LAWNDALE | Unverified | = = |
| 16-22-220-036-0000 | 1458 S KARLOV AVE | Owned by City - | RT-4 | 24 NORTH LAWNDALE | Unverified | - |
| 16-22-224-008-0000 | 1523 S KOLIN AVE | Owned by City - | RT-4 | 24 NORTH LAWNDALE | Unverified | |
| 16-22-224-013-0000 | 1535 S KOLIN AVE | Owned by City - | RT-4 | 24 NORTH LAWNDALE | Unverified | - |
| 16-22-224-022-0000 | 1512 S KILDARE AVE | Owned by City - | RT-4 | 24 NORTH LAWNDALE | Unverified | - |
| 16-22-225-034-0000 | 4234 W 16TH ST | Owned by City - | C1-2 | 24 NORTH LAWNDALE | Unverified | |
| | | | RT-4 | 24 NORTH LAWNDALE | Unverified | |
| 16-22-226-010-0000 | 1527 S TRIPP AVE | Owned by City - | | | | - |
| 16-22-228-039-0000 | 4106 W 16TH ST | Owned by City - | B3-2 | 24 NORTH LAWNDALE | Unverified | - |
| 16-14-426-011-0000 | 3527 W GRENSHAW ST | Owned by City - | RT-4 | 24 NORTH LAWNDALE | Unverified | - |
| 16-14-426-028-0000 | 3524 W ROOSEVELT RD | Owned by City - | PD 793 | 24 NORTH LAWNDALE | Unverified | = = |
| 16-15-427-033-0000 | 4122 W ROOSEVELT RD | Owned by City - | C1-2 | 24 NORTH LAWNDALE | Unverified | - |
| 16-15-427-037-0000 | 4112 W ROOSEVELT RD | Owned by City - | C1-2 | 24 NORTH LAWNDALE | Unverified | |
| 16-23-127-017-0000 | 1545 S RIDGEWAY AVE | Owned by City - | RT-4 | 24 NORTH LAWNDALE | Unverified | - |
| 16-23-314-025-0000 | 1901 S LAWNDALE AVE | Owned by City - | RT-4 | 24 NORTH LAWNDALE | Unverified | _ |
| 16-23-128-008-0000 | 1523 S LAWNDALE AVE | Owned by City - | RT-4 | 24 NORTH LAWNDALE | Unverified | |
| 16-23-128-031-0000 | 1542 S MILLARD AVE | Owned by City - | RT-4 | 24 NORTH LAWNDALE | Unverified | |
| | | | | | | |
| 16-23-425-017-0000 | 2143 S HOMAN AVE | Owned by City - | RT-4 | 24 SOUTH LAWNDALE | Unverified | |
| 16-23-426-013-0000 | 2131 S CHRISTIANA AVE | Owned by City - | RT-4 | 24 SOUTH LAWNDALE | Verified | 10/1/1975 - |
| 16-23-317-004-0000 | 2109 S PULASKI RD | Owned by City - | B3-2 | 24 NORTH LAWNDALE | Unverified | - |
| 16-24-304-034-0000 | 2016 S ALBANY AVE | Owned by City - | C1-2 | 24 NORTH LAWNDALE | Unverified | - |
| 16-24-304-021-0000 | 1904 S ALBANY AVE | Owned by City - | RT-4 | 24 NORTH LAWNDALE | Verified | 2/3/1998 - |
| 16-23-310-019-0000 | 1859 S SPRINGFIELD AVE | Owned by City - | RT-4 | 24 NORTH LAWNDALE | Verified | 4/27/1976 - |
| 16-24-305-002-0000 | 3057 W 19TH ST | Owned by City - | RM-5 | 24 SOUTH LAWNDALE | Unverified | _ |
| 16-23-311-021-0000 | 1853 S AVERS AVE | Owned by City - | RT-4 | 24 NORTH LAWNDALE | Unverified | - |
| 16-24-301-059-0000 | 3150 W 19TH ST | Owned by City - | B3-2 | 24 NORTH LAWNDALE | Unverified | |
| | | | C1-2 | | Unverified | |
| 16-23-308-002-0000 | 1803 S PULASKI RD | Owned by City - | | 24 NORTH LAWNDALE | | - |
| 16-23-315-061-0000 | 1808 S CENTRAL PARK AVE | Owned by City - | RT-4 | 24 NORTH LAWNDALE | Unverified | - |
| 16-23-308-020-0000 | 1800 S HARDING AVE | Owned by City - | RT-4 | 24 NORTH LAWNDALE | Unverified | - |
| 16-15-425-013-0000 | 4328 W ROOSEVELT RD | Owned by City - | PD 1352 | 24 NORTH LAWNDALE | Unverified | - |
| 16-15-415-015-0000 | 1127 S KOSTNER AVE | Owned by City - | PD 1352 | 24 NORTH LAWNDALE | Unverified | |
| 16-15-415-020-0000 | 4346 W GRENSHAW ST | Owned by City - | PD 1352 | 24 NORTH LAWNDALE | Unverified | - |
| 16-15-416-015-0000 | 4219 W ARTHINGTON ST | Owned by City - | M1-2 | 24 WEST GARFIELD PARK | Unverified | - |
| 16-24-104-013-0000 | 3144 W 15TH ST | Owned by City - | RM-5 | 24 NORTH LAWNDALE | Unverified | |
| | | | | | Unverified | |
| 16-23-400-061-0000 | 1644 S DRAKE AVE | Owned by City - | RT-4 | 24 NORTH LAWNDALE | | - |
| 16-23-117-006-0000 | 1419 S AVERS AVE | Owned by City - | RT-4 | 24 NORTH LAWNDALE | Unverified | - |
| 16-23-304-004-0000 | 1613 S HAMLIN AVE | Owned by City - | RT-4 | 24 NORTH LAWNDALE | Unverified | - |
| 16-24-301-004-0000 | 3153 W OGDEN AVE | Owned by City - | B3-2 | 24 NORTH LAWNDALE | Unverified | - |
| 16-23-402-032-0000 | 1630 S TRUMBULL AVE | Owned by City - | RT-4 | 24 NORTH LAWNDALE | Unverified | - |
| 16-23-305-025-0000 | 1612 S LAWNDALE AVE | Owned by City - | RT-4 | 24 NORTH LAWNDALE | Unverified | - |
| 16-23-226-004-0000 | 1311 S HOMAN AVE | Owned by City - | RT-4 | 24 NORTH LAWNDALE | Partially Verified | |
| 16-23-227-001-0000 | 1503 S CHRISTIANA AVE | Owned by City - | RT-4 | 24 NORTH LAWNDALE | Partially Verified | |
| | | | | | | - |
| 16-23-221-019-0000 | 1447 S SAWYER AVE | Owned by City - | RT-4 | 24 NORTH LAWNDALE | Partially Verified | - |
| 16-23-221-016-0000 | 1435 S SAWYER AVE | Owned by City - | RT-4 | 24 NORTH LAWNDALE | Partially Verified | - |
| 16-23-219-002-0000 | 3319 W DOUGLAS BLVD | Owned by City - | RT-4 | 24 NORTH LAWNDALE | Partially Verified | - |
| 16-23-106-022-0000 | 1247 S MILLARD AVE | Owned by City - | RT-4 | 24 NORTH LAWNDALE | Partially Verified | - |
| 16-23-323-019-0000 | 3832 W CERMAK RD | Owned by City - | RT-4 | 24 NORTH LAWNDALE | Partially Verified | - |
| 16-24-305-001-0000 | 3059 W 19TH ST | Owned by City - | RM-5 | 24 SOUTH LAWNDALE | Verified | 10/23/1973 - |
| 16-23-411-008-0000 | 3356 W 19TH ST | Owned by City - | RT-4 | 24 NORTH LAWNDALE | Partially Verified | |
| 16-23-406-018-0000 | 1604 S SAWYER AVE | Owned by City - | B3-2 | 24 NORTH LAWNDALE | Partially Verified | |
| | | | D3-2 | | Partially verified | |
| | | | | | | |
| 16-23-208-018-0000 | 3544 W DOUGLAS BLVD | Owned by City - | RT-4 | 24 NORTH LAWNDALE | Verified | 12/8/2011 - |
| 16-23-208-018-0000 16-22-213-016-0000 | | | RT-4 RT-4 | | Verified Verified | 12/8/2011 - 5/28/1998 - |
| | 3544 W DOUGLAS BLVD | Owned by City - | | 24 NORTH LAWNDALE | | |
| 16-22-213-016-0000 | 3544 W DOUGLAS BLVD 1338 S KARLOV AVE | Owned by City - Owned by City - | RT-4 | 24 NORTH LAWNDALE 24 NORTH LAWNDALE | Verified | 5/28/1998 - |
| 16-22-213-016-0000 16-14-401-033-0000 16-23-104-020-0000 | 3544 W DOUGLAS BLVD 1338 S KARLOV AVE 3412 W FLOURNOY ST | Owned by City - Owned by City - Owned by City - Owned by City - | RT-4 RT-4 | 24 NORTH LAWNDALE 24 NORTH LAWNDALE 24 EAST GARFIELD PARK 24 NORTH LAWNDALE | Verified Verified Verified | 5/28/1998 - 11/14/1989 - 11/21/2001 - |
| 16-22-213-016-0000 16-14-401-033-0000 16-23-104-020-0000 16-23-306-004-0000 | 3544 W DOUGLAS BLVD 1338 S KARLOV AVE 3412 W FLOURNOY ST 1216 S LAWNDALE AVE 1611 S LAWNDALE AVE | Owned by City - | RT-4 RT-4 RT-4 RT-4 | 24 NORTH LAWNDALE 24 NORTH LAWNDALE 24 EAST GARFIELD PARK 24 NORTH LAWNDALE 24 NORTH LAWNDALE | Verified Verified Verified Verified | 5/28/1998 - 11/14/1989 - |
| 16-22-213-016-0000 16-14-401-033-0000 16-23-104-020-0000 16-23-306-004-0000 16-23-120-007-0000 | 3544 W DOUGLAS BLVD 1338 S KARLOV AVE 3412 W FLOURNOY ST 1216 S LAWNDALE AVE 1611 S LAWNDALE AVE 3637 W DOUGLAS BLVD | Owned by City - | RT-4 RT-4 RT-4 RT-4 RT-4 | 24 NORTH LAWNDALE 24 NORTH LAWNDALE 24 EAST GARFIELD PARK 24 NORTH LAWNDALE 24 NORTH LAWNDALE 24 NORTH LAWNDALE | Verified Verified Verified Verified Partially Verified | 5/28/1998 - 11/14/1989 - 11/21/2001 - 3/31/1977 - |
| 16-22-213-016-0000 16-14-401-033-0000 16-23-104-020-0000 16-23-306-004-0000 16-23-120-007-0000 16-23-100-030-0000 | 3544 W DOUGLAS BLVD 1338 S KARLOV AVE 3412 W FLOURNOY ST 1216 S LAWNDALE AVE 1611 S LAWNDALE AVE 3637 W DOUGLAS BLVD 1234 S HARDING AVE | Owned by City - | RT-4 RT-4 RT-4 RT-4 RT-4 | 24 NORTH LAWNDALE 24 NORTH LAWNDALE 24 EAST GARFIELD PARK 24 NORTH LAWNDALE | Verified Verified Verified Verified Partially Verified Verified | 5/28/1998 - 11/14/1989 - 11/21/2001 - 3/31/1977 - 9/22/2000 - |
| 16-22-213-016-0000 16-14-401-03-0000 16-23-104-020-0000 16-23-306-004-0000 16-23-120-007-0000 16-23-120-030-0000 16-22-227-006-0000 | 3544 W DOUGLAS BLVD 1338 S KARLOV AVE 3412 W FLOURNOY ST 1216 S LAWNDALE AVE 1611 S LAWNDALE AVE 3637 W DOUGLAS BLVD 1234 S HARDING AVE 1511 S KEELER AVE | Owned by City | RT-4 RT-4 RT-4 RT-4 RT-4 RT-4 | 24 NORTH LAWNDALE 24 NORTH LAWNDALE 24 EAST GAFFIELD PARK 24 NORTH LAWNDALE | Verified Verified Verified Verified Partially Verified Verified Partially Verified | 5/28/1998 - 11/14/1989 - 11/21/2001 - 3/31/1977 - |
| 16-22-213-016-0000 16-14-401-033-0000 16-23-104-020-0000 16-23-306-004-0000 16-23-120-007-0000 16-23-100-030-0000 16-22-227-006-0000 16-23-101-003-0000 | 3544 W DOUGLAS BLVD 1338 S KARLOV AVE 3412 W FLOURNOY ST 1216 S LAWNDALE AVE 1611 S LAWNDALE AVE 3637 W DOUGLAS BLVD 1234 S HARDING AVE 1511 S KEELER AVE 3921 W ROOSEVELT RD | Owned by City - | RT-4 RT-4 RT-4 RT-4 RT-4 RT-4 RT-4 B3-2 | 24 NORTH LAWNDALE 24 NORTH LAWNDALE 24 EAST GARFIELD PARK 24 NORTH LAWNDALE | Verified Verified Verified Verified Partially Verified Verified Partially Verified Uverified Unverified | 5/28/1998 - 11/14/1989 - 11/21/2001 - 3/31/1977 - 9/22/2000 - |
| 16-22-213-016-0000 16-14-401-033-0000 16-23-104-020-0000 16-23-306-004-0000 16-23-120-007-0000 16-23-100-030-0000 16-22-227-006-0000 16-22-101-003-0000 16-22-020-045-0000 | 3544 W DOUGLAS BLVD 1338 S KARLOV AVE 3412 W FLOURNOY ST 1216 S LAWNDALE AVE 1611 S LAWNDALE AVE 3637 W DOUGLAS BLVD 1234 S HARDING AVE 1511 S KEELER AVE 3921 W ROOSEVELT RD 4257 W ROOSEVELT RD | Owned by City | RT-4 RT-4 RT-4 RT-4 RT-4 RT-4 RT-4 B3-2 C1-2 | 24 NORTH LAWNDALE 24 NORTH LAWNDALE 24 EAST GARFIELD PARK 24 NORTH LAWNDALE | Verified Verified Verified Verified Partially Verified Verified Partially Verified Unverified Unverified | 5/28/1998 - 11/14/1989 - 11/21/2001 - 3/31/1977 - 9/22/2000 - |
| 16-22-213-016-0000 16-14-401-033-0000 16-23-104-020-0000 16-23-306-004-0000 16-23-120-007-0000 16-23-100-030-0000 16-22-227-006-0000 16-23-101-003-0000 | 3544 W DOUGLAS BLVD 1338 S KARLOV AVE 3412 W FLOURNOY ST 1216 S LAWNDALE AVE 1611 S LAWNDALE AVE 3637 W DOUGLAS BLVD 1234 S HARDING AVE 1511 S KEELER AVE 3921 W ROOSEVELT RD | Owned by City - | RT-4 RT-4 RT-4 RT-4 RT-4 RT-4 RT-4 B3-2 | 24 NORTH LAWNDALE 24 NORTH LAWNDALE 24 EAST GARFIELD PARK 24 NORTH LAWNDALE | Verified Verified Verified Verified Partially Verified Verified Partially Verified Uverified Unverified | 5/28/1998 - 11/14/1989 - 11/21/2001 - 3/31/1977 - 9/22/2000 - |
| 16-22-213-016-0000 16-14-401-033-0000 16-23-104-020-0000 16-23-306-004-0000 16-23-120-007-0000 16-23-100-030-0000 16-22-227-006-0000 16-22-101-003-0000 16-22-020-045-0000 | 3544 W DOUGLAS BLVD 1338 S KARLOV AVE 3412 W FLOURNOY ST 1216 S LAWNDALE AVE 1611 S LAWNDALE AVE 3637 W DOUGLAS BLVD 1234 S HARDING AVE 1511 S KEELER AVE 3921 W ROOSEVELT RD 4257 W ROOSEVELT RD | Owned by City | RT-4 RT-4 RT-4 RT-4 RT-4 RT-4 RT-4 B3-2 C1-2 | 24 NORTH LAWNDALE 24 NORTH LAWNDALE 24 EAST GARFIELD PARK 24 NORTH LAWNDALE | Verified Verified Verified Verified Partially Verified Verified Partially Verified Unverified Unverified | 5/28/1998 - 11/14/1989 - 11/21/2001 - 3/31/1977 - 9/22/2000 - |
| 16-22-213-016-0000 16-14-401-033-0000 16-23-104-020-0000 16-23-306-004-0000 16-23-120-007-0000 16-23-120-0030-0000 16-22-227-006-0000 16-23-101-003-0000 16-22-045-0000 16-14-408-003-0000 | 3544 W DOUGLAS BLVD 1338 S KARLOV AVE 3412 W FLOURNOY ST 1216 S LAWNDALE AVE 1611 S LAWNDALE AVE 3637 W DOUGLAS BLVD 1234 S HARDING AVE 1511 S KEELER AVE 3921 W ROOSEVELT RD 4257 W ROOSEVELT RD 3551 W LEXINGTON ST | Owned by City | RT-4 RT-4 RT-4 RT-4 RT-4 RT-4 RT-4 B3-2 C1-2 RT-4 | 24 NORTH LAWNDALE 24 NORTH LAWNDALE 24 EAST GARFIELD PARK 24 NORTH LAWNDALE 24 RORTH LAWNDALE 24 EAST GARFIELD PARK | Verified Verified Verified Verified Partially Verified Verified Partially Verified Unverified Unverified Unverified | 5/28/1998 - 11/14/1989 - 11/21/2001 - 3/31/1977 - 9/22/2000 - |
| 16-22-213-016-0000 16-14-401-033-0000 16-23-104-020-0000 16-23-306-004-0000 16-23-100-030-0000 16-22-100-030-0000 16-22-227-006-0000 16-22-101-003-0000 16-12-408-003-0000 16-15-413-000000 16-15-413-000000 | 3544 W DOUGLAS BLVD 1338 S KARLOV AVE 3412 W FLOURNOY ST 1216 S LAWNDALE AVE 1611 S LAWNDALE AVE 1637 W DOUGLAS BLVD 1234 S HARDING AVE 1511 S KEELER AVE 3921 W ROOSEVELT RD 3551 W LEXINGTON ST 720 S KARLOV AVE 733 S KARLOV AVE | Owned by City | RT-4 RT-4 RT-4 RT-4 RT-4 RT-4 RT-4 RT-4 | 24 NORTH LAWNDALE 24 NORTH LAWNDALE 24 RAST GARFIELD PARK 24 NORTH LAWNDALE 24 RAST GARFIELD PARK 24 WEST GARFIELD PARK 24 WEST GARFIELD PARK | Verified Verified Verified Verified Verified Partially Verified Verified Partially Verified Unverified Unverified Unverified Unverified Unverified Unverified Unverified | 5/28/1998 - 11/14/1989 - 11/21/2001 - 3/31/1977 - 9/22/2000 - |
| 16-22-213-016-0000 16-14-401-033-0000 16-23-104-020-0000 16-23-306-004-0000 16-23-120-007-0000 16-23-120-007-0000 16-23-101-003-0000 16-22-227-006-0000 16-14-408-003-0000 16-15-411-030-0000 16-15-411-030-0000 16-15-411-030-0000 16-15-411-030-0000 | 3544 W DOUGLAS BLVD 1338 S KARLOV AVE 3412 W FLOURNOY ST 1216 S LAWNDALE AVE 1611 S LAWNDALE AVE 16317 W DOUGLAS BLVD 1234 S HARDING AVE 1511 S KEELER AVE 3921 W ROOSEVELT RD 4257 W ROOSEVELT RD 3551 W LEXINGTON ST 720 S KARLOV AVE 1409 S KILBOURN AVE | Owned by City | RT-4 RT-4 RT-4 RT-4 RT-4 RT-4 RT-4 RT-4 | 24 NORTH LAWNDALE 24 NORTH LAWNDALE 24 PAST GARFIELD PARK 24 NORTH LAWNDALE 24 RORTH LAWNDALE 24 FAST GARFIELD PARK 24 WEST GARFIELD PARK 24 WEST GARFIELD PARK 24 WEST GARFIELD PARK 24 NORTH LAWNDALE | Verified Verified Verified Verified Partially Verified Partially Verified Unverified | 5/28/1998 - 11/14/1989 - 11/21/2001 - 3/31/1977 - 9/22/2000 - |
| 16-22-213-016-0000 16-14-401-033-0000 16-23-104-020-0000 16-23-306-004-0000 16-23-120-007-0000 16-23-120-0000 16-22-27-006-0000 16-22-227-006-0000 16-22-202-045-0000 16-15-411-030-0000 16-15-413-006-0000 16-22-203-003-0000 16-22-203-003-0000 | 3544 W DOUGLAS BLVD 1338 S KARLOV AVE 3412 W FLOURNOY ST 1216 S LAWNDALE AVE 1611 S LAWNDALE AVE 1637 W DOUGLAS BLVD 1234 S HARDING AVE 1511 S KEELER AVE 3921 W ROOSEVELT RD 4257 W ROOSEVELT RD 3551 W LEXINGTON ST 720 S KARLOV AVE 733 S KARLOV AVE 1409 S KILBOURN AVE 1254 S KEELER AVE | Owned by City | RT-4 RT-4 RT-4 RT-4 RT-4 RT-4 RT-4 RT-4 | 24 NORTH LAWNDALE 24 NORTH LAWNDALE 24 FAST GARFIELD PARK 24 NORTH LAWNDALE 24 FAST GARFIELD PARK 24 WEST GARFIELD PARK 24 WEST GARFIELD PARK 24 NORTH LAWNDALE 24 NORTH LAWNDALE 24 NORTH LAWNDALE | Verified Verified Verified Verified Verified Partially Verified Partially Verified Unverified | 5/28/1998 - 11/14/1989 - 11/21/2001 - 3/31/1977 - 9/22/2000 - |
| 16-22-213-016-0000 16-14-401-033-0000 16-23-104-020-0000 16-23-306-004-0000 16-23-120-007-0000 16-23-100-030-0000 16-22-101-003-00000 16-22-101-003-00000 16-15-411-030-00000 16-15-411-030-00000 16-15-411-030-00000 16-15-413-006-00000 16-22-109-003-00000 16-22-109-003-00000 16-22-203-040-00000 16-22-203-040-000000 | 3544 W DOUGLAS BLVD 1338 S KARLOV AVE 3412 W FLOURNOY ST 1216 S LAWNDALE AVE 1611 S LAWNDALE AVE 1637 W DOUGLAS BLVD 1234 S HARDING AVE 1511 S KEELER AVE 3921 W ROOSEVELT RD 3551 W LEXINGTON ST 720 S KARLOV AVE 733 S KARLOV AVE 1409 S KILBOURN AVE 1254 S KEELER AVE | Owned by City | RT-4 RT-4 RT-4 RT-4 RT-4 RT-4 RT-4 B3-2 C1-2 RT-4 RS-3 RS-3 RT-4 RT-4 | 24 NORTH LAWNDALE 24 NORTH LAWNDALE 24 RAST GARFIELD PARK 24 NORTH LAWNDALE 24 RORTH LAWNDALE 24 EAST GARFIELD PARK 24 WEST GARFIELD PARK 24 WEST GARFIELD PARK 24 NORTH LAWNDALE 24 NORTH LAWNDALE 24 NORTH LAWNDALE 24 NORTH LAWNDALE | Verified Verified Verified Verified Verified Partially Verified Verified Partially Verified Unverified | 5/28/1988 - 11/14/1989 - 11/21/2001 - 3/31/1977 9/22/2000 - 11/9/1989 |
| 16-22-213-016-0000 16-14-401-033-0000 16-23-104-020-0000 16-23-306-004-0000 16-23-120-007-0000 16-23-120-007-0000 16-23-101-003-0000 16-22-227-006-0000 16-14-408-003-0000 16-15-411-030-0000 16-15-411-030-0000 16-12-203-0000 16-22-203-00000 16-22-109-003-0000 16-22-109-003-0000 16-22-109-003-0000 16-22-109-003-0000 16-22-109-003-0000 16-22-109-003-0000 16-22-109-003-0000 16-22-109-003-0000 16-22-109-003-0000 | 3544 W DOUGLAS BLVD 1338 S KARLOV AVE 3412 W FLOURNOY ST 1216 S LAWNDALE AVE 1611 S LAWNDALE AVE 1611 S LAWNDALE AVE 1637 W DOUGLAS BLVD 1234 S HARDING AVE 1511 S KEELER AVE 3921 W ROOSEVELT RD 4257 W ROOSEVELT RD 3551 W LEXINGTON ST 720 S KARLOV AVE 1409 S KILBOURN AVE 1254 S KEELER AVE 1295 K RAILOV AVE 1219 S KARLOV AVE 1219 S KARLOV AVE | Owned by City | RT-4 RT-4 RT-4 RT-4 RT-4 RT-4 RT-4 B3-2 C1-2 RT-4 RS-3 RS-3 RT-4 RT-4 RT-4 RT-4 RT-4 RT-4 | 24 NORTH LAWNDALE 24 NORTH LAWNDALE 24 RAST GARFIELD PARK 24 NORTH LAWNDALE 24 EAST GARFIELD PARK 24 WEST GARFIELD PARK 24 WEST GARFIELD PARK 24 NORTH LAWNDALE | Verified Verified Verified Verified Verified Partially Verified Verified Partially Verified Unverified Verified Verified | 5/28/1998 - 11/14/1989 - 11/21/2001 - 3/31/1977 - 9/22/2000 - |
| 16-22-213-016-0000 16-14-401-03-0000 16-23-306-004-0000 16-23-306-004-0000 16-23-120-007-0000 16-23-120-007-0000 16-23-101-003-0000 16-22-227-006-0000 16-13-411-030-0000 16-15-411-030-0000 16-15-411-030-0000 16-15-411-030-0000 16-22-203-040-0000 16-22-203-040-0000 16-22-203-040-0000 16-22-101-11-00000 16-23-00000000000000000000000000000000000 | 3544 W DOUGLAS BLVD 1338 S KARLOV AVE 3412 W FLOURNOY ST 1216 S LAWNDALE AVE 1611 S LAWNDALE AVE 1611 S LAWNDALE AVE 1611 S LAWNDALE AVE 1637 W DOUGLAS BLVD 1234 S HARDING AVE 1511 S KEELER AVE 3921 W ROOSEVELT RD 4257 W ROOSEVELT RD 3551 W LEXINGTON ST 720 S KARLOV AVE 733 S KARLOV AVE 1249 S KILBOURN AVE 1254 S KEELER AVE 1219 S KARLOV AVE 1217 S TROY ST 4709 W HARRISON ST | Owned by City | RT-4 RT-4 RT-4 RT-4 RT-4 RT-4 B3-2 C1-2 RT-4 RS-3 RS-3 RS-3 RT-4 RT-4 RT-4 RM-5 M1-2 | 24 NORTH LAWNDALE 24 NORTH LAWNDALE 24 FAST GARFIELD PARK 24 NORTH LAWNDALE 24 FAST GARFIELD PARK 24 WEST GARFIELD PARK 24 WEST GARFIELD PARK 24 WEST GARFIELD PARK 24 NORTH LAWNDALE | Verified Verified Verified Verified Verified Partially Verified Partially Verified Unverified | 5/28/1988 - 11/14/1989 - 11/21/2001 - 3/31/1977 9/22/2000 - 11/9/1989 |
| 16-22-213-016-0000 16-14-401-033-0000 16-23-104-020-0000 16-23-306-004-0000 16-23-120-007-0000 16-23-120-007-0000 16-23-101-003-0000 16-22-227-006-0000 16-14-408-003-0000 16-15-411-030-0000 16-15-411-030-0000 16-12-203-0000 16-22-203-00000 16-22-109-003-0000 16-22-109-003-0000 16-22-109-003-0000 16-22-109-003-0000 16-22-109-003-0000 16-22-109-003-0000 16-22-109-003-0000 16-22-109-003-0000 16-22-109-003-0000 | 3544 W DOUGLAS BLVD 1338 S KARLOV AVE 3412 W FLOURNOY ST 1216 S LAWNDALE AVE 1611 S LAWNDALE AVE 1611 S LAWNDALE AVE 1637 W DOUGLAS BLVD 1234 S HARDING AVE 1511 S KEELER AVE 3921 W ROOSEVELT RD 4257 W ROOSEVELT RD 3551 W LEXINGTON ST 720 S KARLOV AVE 1409 S KILBOURN AVE 1254 S KEELER AVE 1295 K RAILOV AVE 1219 S KARLOV AVE 1219 S KARLOV AVE | Owned by City | RT-4 RT-4 RT-4 RT-4 RT-4 RT-4 RT-4 B3-2 C1-2 RT-4 RS-3 RS-3 RT-4 RT-4 RT-4 RT-4 RT-4 RT-4 | 24 NORTH LAWNDALE 24 NORTH LAWNDALE 24 RAST GARFIELD PARK 24 NORTH LAWNDALE 24 EAST GARFIELD PARK 24 WEST GARFIELD PARK 24 WEST GARFIELD PARK 24 NORTH LAWNDALE | Verified Verified Verified Verified Verified Partially Verified Verified Partially Verified Unverified Verified Verified | 5/28/1988 - 11/14/1989 - 11/21/2001 - 3/31/1977 9/22/2000 - 11/9/1989 |
| 16-22-213-016-0000 16-14-401-03-0000 16-23-306-004-0000 16-23-306-004-0000 16-23-120-007-0000 16-23-120-007-0000 16-23-101-003-0000 16-22-227-006-0000 16-13-411-030-0000 16-15-411-030-0000 16-15-411-030-0000 16-15-411-030-0000 16-22-203-040-0000 16-22-203-040-0000 16-22-203-040-0000 16-22-101-11-00000 16-23-00000000000000000000000000000000000 | 3544 W DOUGLAS BLVD 1338 S KARLOV AVE 3412 W FLOURNOY ST 1216 S LAWNDALE AVE 1611 S LAWNDALE AVE 1611 S LAWNDALE AVE 1611 S LAWNDALE AVE 1637 W DOUGLAS BLVD 1234 S HARDING AVE 1511 S KEELER AVE 3921 W ROOSEVELT RD 4257 W ROOSEVELT RD 3551 W LEXINGTON ST 720 S KARLOV AVE 733 S KARLOV AVE 1249 S KILBOURN AVE 1254 S KEELER AVE 1219 S KARLOV AVE 1217 S TROY ST 4709 W HARRISON ST | Owned by City | RT-4 RT-4 RT-4 RT-4 RT-4 RT-4 B3-2 C1-2 RT-4 RS-3 RS-3 RS-3 RT-4 RT-4 RT-4 RM-5 M1-2 | 24 NORTH LAWNDALE 24 NORTH LAWNDALE 24 RAST GARFIELD PARK 24 NORTH LAWNDALE 24 RAST GARFIELD PARK 24 WEST GARFIELD PARK 24 WEST GARFIELD PARK 24 NORTH LAWNDALE 24 AUSTIN 24 AUSTIN 24 AUSTIN 24 NORTH LAWNDALE | Verified Verified Verified Verified Verified Partially Verified Partially Verified Unverified | 5/28/1988 - 11/14/1989 - 11/21/2001 - 3/31/1977 9/22/2000 - 11/9/1989 |
| 16-22-213-016-0000 16-14-401-033-0000 16-23-104-020-0000 16-23-306-004-0000 16-23-120-007-0000 16-23-100-030-0000 16-22-101-003-00000 16-22-101-003-00000 16-15-411-030-00000 16-15-411-030-00000 16-15-411-030-00000 16-15-411-0000000 16-15-411-00000000000000000000000000000000 | 3544 W DOUGLAS BLVD 1338 S KARLOV AVE 3412 W FLOURNOY ST 1216 S LAWNDALE AVE 1611 S LAWNDALE AVE 1611 S LAWNDALE AVE 1637 W DOUGLAS BLVD 1234 S HARDING AVE 1511 S KEELER AVE 3921 W ROOSEVELT RD 3551 W LEXINGTON ST 720 S KARLOV AVE 733 S KARLOV AVE 1409 S KILBOURN AVE 1254 S KEELER AVE 1219 S KARLOV AVE 1217 S TROY ST 4709 W HARRISON ST 4709 W HARRISON ST 4708 W FLOURNOY ST | Owned by City | RT-4 RT-4 RT-4 RT-4 RT-4 RT-4 RT-4 RT-4 | 24 NORTH LAWNDALE 24 NORTH LAWNDALE 24 RAST GARFIELD PARK 24 NORTH LAWNDALE 24 WEST GARFIELD PARK 24 WEST GARFIELD PARK 24 WEST GARFIELD PARK 24 NORTH LAWNDALE 24 AUSTIN 24 AUSTIN | Verified Verified Verified Verified Verified Partially Verified Partially Verified Unverified | 5/28/1988 - 11/14/1989 - 11/21/2001 - 3/31/1977 9/22/2000 - 11/9/1989 |
| 16-22-213-016-0000 16-14-401-033-0000 16-23-104-020-0000 16-23-306-004-0000 16-23-120-007-0000 16-23-120-007-0000 16-23-101-003-0000 16-22-227-006-0000 16-14-408-003-0000 16-15-411-030-0000 16-15-411-030-0000 16-12-203-0000 16-15-411-00000 16-15-15-13-00-0000 16-22-109-003-0000 16-22-109-003-0000 16-23-005-00000 16-23-005-00000 16-23-005-00000 16-24-101-011-0000 16-15-300-034-0000 16-15-300-034-0000 16-22-07-009-0000 | 3544 W DOUGLAS BLVD 1338 S KARLOV AVE 3412 W FLOURNOY ST 1216 S LAWNDALE AVE 1611 S LAWNDALE AVE 1637 W DOUGLAS BLVD 1234 S HARDING AVE 1511 S KEELER AVE 3921 W ROOSEVELT RD 4257 W ROOSEVELT RD 4257 W ROOSEVELT RD 5515 W EKINGTON ST 720 S KARLOV AVE 733 S KARLOV AVE 1249 S KIRBOURN AVE 1254 S KEELER AVE 1219 S KARLOV AVE 1219 S KARLOV AVE 1217 S TROY ST 4709 W HARRISON ST 4708 W HARRISON ST 4708 W FLOURNOY ST 1604 S PULASKI RD | Owned by City | RT-4 RT-4 RT-4 RT-4 RT-4 RT-4 B3-2 C1-2 RT-4 RS-3 RS-3 RT-4 RT-4 RT-4 RT-4 RT-4 RT-5 M1-2 M1-2 B3-2 | 24 NORTH LAWNDALE 24 NORTH LAWNDALE 24 RAST GARFIELD PARK 24 NORTH LAWNDALE 24 RAST GARFIELD PARK 24 WEST GARFIELD PARK 24 WEST GARFIELD PARK 24 NORTH LAWNDALE 24 AUSTIN 24 AUSTIN 24 AUSTIN 24 NORTH LAWNDALE | Verified Verified Verified Verified Verified Partially Verified Partially Verified Unverified | 5/28/1988 - 11/14/1989 - 11/21/2001 - 3/31/1977 9/22/2000 - 11/9/1989 |
| 16-22-213-016-0000 16-14-401-033-0000 16-23-104-020-0000 16-23-306-004-0000 16-23-120-007-0000 16-23-120-007-0000 16-23-101-003-00000 16-23-101-003-00000 16-23-101-003-00000 16-13-411-030-00000 16-15-411-030-00000 16-15-411-0000000 16-22-203-040-00000 16-22-203-040-00000 16-22-203-040-00000 16-22-203-040-00000 16-22-203-040-00000 16-22-203-040-00000 16-23-00000000000000000000000000000000000 | 3544 W DOUGLAS BLVD 1338 S KARLOV AVE 3412 W FLOURNOY ST 1216 S LAWNDALE AVE 1611 S LAWNDALE AVE 1611 S LAWNDALE AVE 1637 W DOUGLAS BLVD 1234 S HARDING AVE 1511 S KEELER AVE 3921 W ROOSEVELT RD 3551 W LEXINGTON ST 720 S KARLOV AVE 733 S KARLOV AVE 1409 S KILBOURN AVE 1245 S KEELER AVE 1219 S KARLOV AVE 1217 S TROY ST 4709 W HARRISON ST 4708 W FLOURNOY ST 1604 S PULASKI RD 3947 W ROOSEVELT RD 3853 W FLOURNOY ST | Owned by City | RT-4 RT-4 RT-4 RT-4 RT-4 RT-4 RT-4 RT-4 | 24 NORTH LAWNDALE 24 NORTH LAWNDALE 24 RAST GARFIELD PARK 24 NORTH LAWNDALE 24 WEST GARFIELD PARK 24 WEST GARFIELD PARK 24 WEST GARFIELD PARK 24 NORTH LAWNDALE 24 NORTH LAWNDALE 24 NORTH LAWNDALE 24 NORTH LAWNDALE 24 AUSTIN 24 AUSTIN 24 AUSTIN 24 NORTH LAWNDALE 24 WEST GARFIELD PARK | Verified Verified Verified Verified Verified Partially Verified Verified Partially Verified Unverified | 5/28/1988 - 11/14/1989 - 11/21/2001 - 3/31/1977 9/22/2000 - 11/9/1989 |
| 16-22-213-016-0000 16-14-401-033-0000 16-23-104-020-0000 16-23-306-004-0000 16-23-120-007-0000 16-23-120-007-0000 16-23-101-003-0000 16-22-227-006-0000 16-13-408-003-0000 16-15-411-030-0000 16-15-411-030-0000 16-15-411-030-0000 16-22-203-0000 16-22-203-0000 16-23-101-0000 16-23-101-0000 16-23-101-0000 16-23-100-00000 16-23-100-0000 16-23-100-0000 16-23-100-00000 16-23-100-00000 16-23-100-005-00000 16-23-100-005-00000 16-23-100-005-00000 16-23-100-005-00000 16-23-100-005-00000 16-23-100-005-00000 16-23-100-005-00000 16-23-100-005-00000 16-23-100-005-00000 16-23-100-005-00000 | 3544 W DOUGLAS BLVD 1338 S KARLOV AVE 3412 W FLOURNOY ST 1216 S LAWNDALE AVE 1611 S LAWNDALE AVE 1637 W DOUGLAS BLVD 1234 S HARDING AVE 1511 S KEELER AVE 3921 W ROOSEVELT RD 4257 W ROOSEVELT RD 4257 W ROOSEVELT RD 4258 W ROOSEVELT RD 4258 W ROOSEVELT RD 4258 W ROOSEVELT RD 4259 W ROOSEVELT RD 4259 W ROOSEVELT RD 4251 W ROOSEVELT RD 4251 W ROOSEVELT RD 4252 S KARLOV AVE 1249 S KIRBOURN AVE 1254 S KEELER AVE 1219 S KARLOV AVE 1219 S KARLOV AVE 1219 S TROY ST 4709 W HARRISON ST 4708 W FLOURNOY ST 1604 S PULASKI RD 3947 W ROOSEVELT RD 3853 W FLOURNOY ST 1222 S AVERS AVE | Owned by City | RT-4 RT-4 RT-4 RT-4 RT-4 RT-4 B3-2 C1-2 RT-4 RS-3 RT-4 RT-4 RT-4 RT-4 RT-5 M1-2 B3-2 B3-2 RT-4 RT-4 | 24 NORTH LAWNDALE 24 NORTH LAWNDALE 24 RAST GARFIELD PARK 24 NORTH LAWNDALE 24 WEST GARFIELD PARK 24 WEST GARFIELD PARK 24 WEST GARFIELD PARK 24 NORTH LAWNDALE 24 WEST GARFIELD PARK 24 WEST GARFIELD PARK 24 WEST GARFIELD PARK 24 NORTH LAWNDALE | Verified Verified Verified Verified Verified Partially Verified Partially Verified Unverified | 5/28/1988 - 11/14/1989 - 11/21/2001 - 3/31/1977 9/22/2000 - 11/9/1989 |
| 16-22-213-016-0000 16-13-104-020-0000 16-23-306-004-0000 16-23-306-004-0000 16-23-120-007-0000 16-23-120-007-0000 16-22-227-006-0000 16-13-103-0000 16-13-413-006-0000 16-15-413-006-0000 16-15-413-006-0000 16-15-413-006-0000 16-22-203-040-0000 16-22-109-003-00000 16-22-206-007-0000 16-22-206-007-0000 16-15-300-036-00000 16-15-300-036-00000 16-15-300-036-00000 16-15-300-036-00000 16-15-300-036-00000 16-15-300-036-00000 16-22-101-000000000000000000000000000000 | 3544 W DOUGLAS BLVD 1338 S KARLOV AVE 3412 W FLOURNOY ST 1216 S LAWNDALE AVE 1611 S LAWNDALE AVE 1611 S LAWNDALE AVE 1613 S LOUGLAS BLVD 1234 S HARDING AVE 1511 S KEELER AVE 3921 W ROOSEVELT RD 3551 W LEXINGTON ST 720 S KARLOV AVE 1409 S KILBOURN AVE 1245 S KARLOV AVE 1217 S TROY ST 4709 W HARRISON ST 4709 W HARRISON ST 4709 W HARRISON ST 4709 W HARRISON ST 4708 W FLOURNOY ST 1604 S PULASKI RD 3853 W FLOURNOY ST 1222 S AVERS AVE 1224 S NOEPENDENCE BLVD | Owned by City | RT-4 RT-4 RT-4 RT-4 RT-4 RT-4 RT-4 RT-4 | 24 NORTH LAWNDALE 24 NORTH LAWNDALE 24 RAST GARFIELD PARK 24 NORTH LAWNDALE 24 PAST GARFIELD PARK 24 WEST GARFIELD PARK 24 WEST GARFIELD PARK 24 NORTH LAWNDALE | Verified Verified Verified Verified Verified Partially Verified Verified Partially Verified Unverified | 5/28/1988 - 11/14/1989 - 11/21/2001 - 3/31/1977 9/22/2000 - 11/9/1989 |
| 16-22-213-016-0000 16-14-401-033-0000 16-23-104-020-0000 16-23-306-004-0000 16-23-120-007-0000 16-23-120-007-0000 16-23-101-003-00000 16-23-101-003-00000 16-23-101-003-00000 16-13-411-030-0000 16-15-411-030-00000 16-15-411-030-00000 16-22-109-003-00000 16-22-109-003-00000 16-22-109-003-00000 16-22-203-040-00000 16-23-103-000000 16-23-103-00000000000000000000000000000000 | 3544 W DOUGLAS BLVD 1338 S KARLOV AVE 3412 W FLOURNOY ST 1216 S LAWNDALE AVE 1611 S LAWNDALE AVE 1611 S LAWNDALE AVE 1637 W DOUGLAS BLVD 1234 S HARDING AVE 1511 S KEELER AVE 3921 W ROOSEVELT RD 3551 W LEXINGTON ST 720 S KARLOV AVE 733 S KARLOV AVE 1409 S KILBOURN AVE 1245 S KEELER AVE 1219 S KARLOV AVE 1217 S TROY ST 4709 W HARRISON ST 4709 W HARRISON ST 4708 W FLOURNOY ST 1604 S PULASKI RD 3947 W ROOSEVELT RD 3853 W FLOURNOY ST 1222 S AVERS AVE 1245 S INDEOSEVELT RD 3853 W FLOURNOY ST 1222 S AVERS AVE | Owned by City | RT-4 RT-4 RT-4 RT-4 RT-4 RT-4 RT-4 RT-4 | 24 NORTH LAWNDALE 24 NORTH LAWNDALE 24 RAST GARFIELD PARK 24 NORTH LAWNDALE 24 WEST GARFIELD PARK 24 WEST GARFIELD PARK 24 WEST GARFIELD PARK 24 NORTH LAWNDALE 24 NORTH LAWNDALE 24 NORTH LAWNDALE 24 NORTH LAWNDALE 24 AUSTIN 24 AUSTIN 24 AUSTIN 24 NORTH LAWNDALE 24 WEST GARFIELD PARK 24 NORTH LAWNDALE | Verified Verified Verified Verified Verified Verified Partially Verified Unverified | 5/28/1988 - 11/14/1989 - 11/21/2001 - 3/31/1977 9/22/2000 - 11/9/1989 |
| 16-22-213-016-0000 16-14-401-033-0000 16-23-104-020-0000 16-23-306-004-0000 16-23-306-004-0000 16-23-120-007-0000 16-23-101-003-0000 16-22-227-006-0000 16-14-408-003-0000 16-15-411-030-0000 16-15-411-030-0000 16-15-411-030-0000 16-15-411-030-0000 16-22-109-003-0000 16-22-109-003-0000 16-22-109-003-0000 16-23-103-00000 16-23-103-00000 16-23-100-00000 16-23-100-00000 16-23-100-005-00000 16-23-100-005-00000 16-23-100-005-00000 16-23-100-005-00000 16-23-100-005-00000 16-23-100-005-00000 16-23-100-005-00000 16-23-100-005-00000 16-23-100-005-00000 16-23-100-005-00000 16-23-100-005-00000 16-23-100-005-00000 16-23-100-005-00000 16-23-100-005-00000 16-23-100-005-00000 16-23-100-005-00000 16-23-100-005-00000 16-23-100-005-00000 16-23-100-005-00000 16-23-100-005-000000 16-23-309-017-000000 | 3544 W DOUGLAS BLVD 1338 S KARLOV AVE 3412 W FLOURNOY ST 1216 S LAWNDALE AVE 1611 S LAWNDALE AVE 1637 W DOUGLAS BLVD 1234 S HARDING AVE 1511 S KEELER AVE 3921 W ROOSEVELT RD 4257 W ROOSEVELT RD 4257 W ROOSEVELT RD 4258 W ROOSEVELT RD 4258 W ROOSEVELT RD 4258 W ROOSEVELT RD 4258 W ROOSEVELT RD 4259 W ROOSEVELT RD 4258 W ROOSEVELT RD 4259 W ROOSEVELT RD 4258 KARLOV AVE 1254 S KARLOV AVE 1254 S KARLOV AVE 1254 S KARLOV AVE 1219 S KARLOV AVE 1219 S KARLOV ST 4709 W HARRISON ST 4708 W FLOURNOY ST 14708 W FLOURNOY ST 14708 W FLOURNOY ST 14708 W FLOURNOY ST 1222 S AVERS AVE 1245 S INDEPENDENCE BLVD 2111 S PULASKI RD 1847 S HARDING AVE | Owned by City | RT-4 RT-4 RT-4 RT-4 RT-4 RT-4 B3-2 CT-2 RT-4 RS-3 RT-4 RT-4 RT-5 M1-2 B3-2 B3-2 RT-4 RT-4 RT-4 RT-5 M1-2 RT-4 RT-4 RT-5 RT-4 RT-6 RT-7 RT-7 RT-7 RT-7 RT-7 RT-1 RT-1 RT-1 RT-1 RT-1 RT-1 RT-1 RT-1 | 24 NORTH LAWNDALE 24 NORTH LAWNDALE 24 RAST GARFIELD PARK 24 NORTH LAWNDALE | Verified Verified Verified Verified Verified Partially Verified Partially Verified Unverified Verified Unverified | 5/28/1988 - 11/14/1989 - 11/21/2001 - 3/31/1977 9/22/2000 - 11/9/1989 |
| 16-22-213-016-0000 16-14-401-033-0000 16-23-104-020-0000 16-23-306-004-0000 16-23-120-007-0000 16-23-120-007-0000 16-23-101-003-00000 16-23-101-003-00000 16-23-101-003-00000 16-13-411-030-0000 16-15-411-030-00000 16-15-411-030-00000 16-22-109-003-00000 16-22-109-003-00000 16-22-109-003-00000 16-22-203-040-00000 16-23-103-000000 16-23-103-00000000000000000000000000000000 | 3544 W DOUGLAS BLVD 1338 S KARLOV AVE 3412 W FLOURNOY ST 1216 S LAWNDALE AVE 1611 S LAWNDALE AVE 1611 S LAWNDALE AVE 1637 W DOUGLAS BLVD 1234 S HARDING AVE 1511 S KEELER AVE 3921 W ROOSEVELT RD 3551 W LEXINGTON ST 720 S KARLOV AVE 733 S KARLOV AVE 1409 S KILBOURN AVE 1245 S KEELER AVE 1219 S KARLOV AVE 1217 S TROY ST 4709 W HARRISON ST 4709 W HARRISON ST 4708 W FLOURNOY ST 1604 S PULASKI RD 3947 W ROOSEVELT RD 3853 W FLOURNOY ST 1222 S AVERS AVE 1245 S INDEOSEVELT RD 3853 W FLOURNOY ST 1222 S AVERS AVE | Owned by City | RT-4 RT-4 RT-4 RT-4 RT-4 RT-4 RT-4 RT-4 | 24 NORTH LAWNDALE 24 NORTH LAWNDALE 24 RAST GARFIELD PARK 24 NORTH LAWNDALE 24 WEST GARFIELD PARK 24 WEST GARFIELD PARK 24 WEST GARFIELD PARK 24 NORTH LAWNDALE 24 NORTH LAWNDALE 24 NORTH LAWNDALE 24 NORTH LAWNDALE 24 AUSTIN 24 AUSTIN 24 AUSTIN 24 NORTH LAWNDALE 24 WEST GARFIELD PARK 24 NORTH LAWNDALE | Verified Verified Verified Verified Verified Verified Partially Verified Unverified | 5/28/1988 - 11/14/1989 - 11/21/2001 - 3/31/1977 9/22/2000 - 11/9/1989 |
| 16-22-213-016-0000 16-14-401-033-0000 16-23-104-020-0000 16-23-306-004-0000 16-23-306-004-0000 16-23-120-007-0000 16-23-101-003-0000 16-22-227-006-0000 16-14-408-003-0000 16-15-411-030-0000 16-15-411-030-0000 16-15-411-030-0000 16-15-411-030-0000 16-22-109-003-0000 16-22-109-003-0000 16-22-109-003-0000 16-23-103-00000 16-23-103-00000 16-23-100-00000 16-23-100-00000 16-23-100-005-00000 16-23-100-005-00000 16-23-100-005-00000 16-23-100-005-00000 16-23-100-005-00000 16-23-100-005-00000 16-23-100-005-00000 16-23-100-005-00000 16-23-100-005-00000 16-23-100-005-00000 16-23-100-005-00000 16-23-100-005-00000 16-23-100-005-00000 16-23-100-005-00000 16-23-100-005-00000 16-23-100-005-00000 16-23-100-005-00000 16-23-100-005-00000 16-23-100-005-00000 16-23-100-005-000000 16-23-309-017-000000 | 3544 W DOUGLAS BLVD 1338 S KARLOV AVE 3412 W FLOURNOY ST 1216 S LAWNDALE AVE 1611 S LAWNDALE AVE 1637 W DOUGLAS BLVD 1234 S HARDING AVE 1511 S KEELER AVE 3921 W ROOSEVELT RD 4257 W ROOSEVELT RD 4257 W ROOSEVELT RD 4258 W ROOSEVELT RD 4258 W ROOSEVELT RD 4258 W ROOSEVELT RD 4258 W ROOSEVELT RD 4259 W ROOSEVELT RD 4258 W ROOSEVELT RD 4259 W ROOSEVELT RD 4258 KARLOV AVE 1254 S KARLOV AVE 1254 S KARLOV AVE 1254 S KARLOV AVE 1219 S KARLOV AVE 1219 S KARLOV ST 4709 W HARRISON ST 4708 W FLOURNOY ST 14708 W FLOURNOY ST 14708 W FLOURNOY ST 14708 W FLOURNOY ST 1222 S AVERS AVE 1245 S INDEPENDENCE BLVD 2111 S PULASKI RD 1847 S HARDING AVE | Owned by City | RT-4 RT-4 RT-4 RT-4 RT-4 RT-4 B3-2 CT-2 RT-4 RS-3 RT-4 RT-4 RT-5 M1-2 B3-2 B3-2 RT-4 RT-4 RT-4 RT-5 M1-2 RT-4 RT-4 RT-5 RT-4 RT-6 RT-7 RT-7 RT-7 RT-7 RT-7 RT-1 RT-1 RT-1 RT-1 RT-1 RT-1 RT-1 RT-1 | 24 NORTH LAWNDALE 24 NORTH LAWNDALE 24 RAST GARFIELD PARK 24 NORTH LAWNDALE | Verified Verified Verified Verified Verified Partially Verified Partially Verified Unverified Verified Unverified | 5/28/1988 - 11/14/1989 - 11/21/2001 - 3/31/1977 9/22/2000 - 11/9/1989 |
| 16-22-213-016-0000 16-13-104-020-0000 16-23-306-004-0000 16-23-306-004-0000 16-23-120-007-0000 16-23-100-300-0000 16-22-227-006-0000 16-23-101-003-0000 16-13-101-003-0000 16-13-413-006-0000 16-15-413-006-0000 16-15-413-006-0000 16-22-109-003-00000 16-22-109-003-00000 16-22-206-007-00000 16-23-100-005-00000 16-15-300-005-00000 16-15-300-005-00000 16-15-300-005-00000 16-15-300-005-00000 16-15-300-005-00000 16-23-105-005-00000 16-23-105-005-000000 16-23-105-005-000000000000000000000000000000 | 3544 W DOUGLAS BLVD 1338 S KARLOV AVE 3412 W FLOURNOY ST 1216 S LAWNDALE AVE 1611 S LAWNDALE AVE 1611 S LAWNDALE AVE 1611 S LAWNDALE AVE 1611 S KELER AVE 1511 S KEELER AVE 1511 S KEELER AVE 1511 S KEELER AVE 1511 S KEELER AVE 1512 S KARLOV AVE 1513 S KARLOV AVE 1513 S KARLOV AVE 1409 S KILBOURN AVE 1249 S KARLOV AVE 1217 S TROY ST 4709 W HARRISON ST 4709 W HARRISON ST 4709 W HARRISON ST 4709 W HARRISON ST 1604 S PULASKI RD 3873 W FLOURNOY ST 1622 S AVERS AVE 1221 S INDEPENDENCE BLVD 1211 S PULASKI RD 1847 S HARDING AVE 1255 S CHRISTIANA AVE | Owned by City | RT-4 RT-4 RT-4 RT-4 RT-4 RT-4 RT-4 RT-4 | 24 NORTH LAWNDALE 24 NORTH LAWNDALE 24 RAST GARFIELD PARK 24 NORTH LAWNDALE 24 PAST GARFIELD PARK 24 WEST GARFIELD PARK 24 WEST GARFIELD PARK 24 NORTH LAWNDALE | Verified Verified Verified Verified Verified Verified Partially Verified Verified Unverified | 5/28/1988 - 11/14/1989 - 11/21/2001 - 3/31/1977 9/22/2000 - 11/9/1989 |
| 16-22-213-016-0000 16-14-401-033-0000 16-23-104-020-0000 16-23-306-004-0000 16-23-306-004-0000 16-23-120-007-0000 16-23-101-003-0000 16-23-101-003-0000 16-14-408-003-0000 16-15-411-030-0000 16-15-411-030-0000 16-15-411-030-0000 16-15-411-030-0000 16-15-411-030-0000 16-15-411-030-0000 16-15-411-030-0000 16-15-300-00000 16-15-300-010-0000 16-15-300-010-0000 16-15-300-010-0000 16-15-300-010-0000 16-23-100-005-0000 16-23-100-005-0000 16-23-101-005-0000 16-23-101-005-0000 16-23-101-005-0000 16-23-101-005-0000 16-23-101-005-0000 16-23-101-005-0000 16-23-101-005-0000 16-23-101-005-0000 16-23-101-005-0000 16-23-101-005-0000 16-23-101-005-0000 16-23-101-005-0000 16-23-101-005-0000 16-23-101-005-0000 16-23-101-005-0000 16-23-101-005-0000 16-23-101-005-0000 16-23-101-005-0000 | 3544 W DOUGLAS BLVD 1338 S KARLOV AVE 3412 W FLOURNOY ST 1216 S LAWNDALE AVE 1611 S LAWNDALE AVE 1637 W DOUGLAS BLVD 1234 S HARDING AVE 1511 S KEELER AVE 3921 W ROOSEVELT RD 4257 W ROOSEVELT RD 4257 W ROOSEVELT RD 4257 W ROOSEVELT RD 4258 W ROOSEVELT RD 4258 W ROOSEVELT RD 4258 W ROOSEVELT RD 4258 W ROOSEVELT RD 4251 W ROOSEVELT RD 4251 W ROOSEVELT RD 4251 W ROOSEVELT RD 425 S KARLOV AVE 1254 S KARLOV AVE 1254 S KEELER AVE 1219 S KARLOV AVE 1219 S KARLOV AVE 1219 S KARLOV ST 4709 W HARRISON ST 4709 W HARRISON ST 4709 W HARRISON ST 4709 W FLOURNOY ST 1204 S PULDKIN RD 3947 W ROOSEVELT RD 3853 W FLOURNOY ST 1225 S AVERS AVE 1245 S INDEPENDENCE BLVD 2111 S PULASKI RD 1847 S HARDING AVE 1555 S CHRISTIANA AVE 1256 S ALBANY AVE | Owned by City | RT-4 RT-4 RT-4 RT-4 RT-4 RT-4 B3-2 CT-2 RT-4 RS-3 RT-4 RT-4 RT-5 M1-2 B3-2 B3-2 RT-4 RT-4 RT-4 RT-4 RT-4 RT-4 RT-4 RT-4 | 24 NORTH LAWNDALE 24 NORTH LAWNDALE 24 RAST GARFIELD PARK 24 NORTH LAWNDALE | Verified Verified Verified Verified Verified Partially Verified Partially Verified Unverified | 5/28/1988 - 11/14/1989 - 11/21/2001 - 3/31/1977 9/22/2000 - 11/9/1989 |
| 16-22-213-016-0000 16-13-104-020-0000 16-23-306-004-0000 16-23-306-004-0000 16-23-120-007-0000 16-23-120-007-0000 16-23-101-003-00000 16-22-227-006-0000 16-13-413-006-0000 16-15-413-006-0000 16-15-413-006-0000 16-15-413-006-0000 16-22-109-003-00000 16-22-109-003-00000 16-22-109-003-00000 16-22-206-007-00000 16-23-100-0000000 16-15-300-00000000000000000000000000000000 | 3544 W DOUGLAS BLVD 1338 S KARLOV AVE 3412 W FLOURNOY ST 1216 S LAWNDALE AVE 1611 S LAWNDALE AVE 1611 S LAWNDALE AVE 1611 S LAWNDALE AVE 1611 S KARLOV AVE 1511 S KEELER AVE 1511 S KEELER AVE 1511 S KEELER AVE 1512 S KARLOV AVE 1409 S KILBOURN AVE 1409 S KARLOV AVE 1409 S KARLOV AVE 1219 S KARLOV AVE 1217 S TROY ST 4709 W HARRISON ST 4709 W HARRISON ST 4709 W HARRISON ST 1604 S PULASKI RD 3854 W FLOURNOY ST 1604 S PULASKI RD 3854 W FLOURNOY ST 1222 S AVERS AVE 1225 S INDEPENDENCE BLVD 2111 S PULASKI RD 1847 S HARDING AVE 1555 S CHRISTIANA AVE 1550 S KEDZIE AVE 1530 S KEDZIE AVE 1530 S KEDZIE AVE 1530 S KEDZIE AVE | Owned by City | RT-4 RT-4 RT-4 RT-4 RT-4 RT-4 RT-4 RT-3 RT-4 RT-4 RT-4 RT-4 RT-4 RT-4 RT-4 RT-4 | 24 NORTH LAWNDALE 24 NORTH LAWNDALE 24 RAST GARFIELD PARK 24 NORTH LAWNDALE 24 PAST GARFIELD PARK 24 WEST GARFIELD PARK 24 WEST GARFIELD PARK 24 NORTH LAWNDALE | Verified Verified Verified Verified Verified Verified Partially Verified Verified Inverified Unverified | 5/28/1998 - 11/14/1989 - 11/12/2001 - 3/31/1977 - 9/22/2000 - 11/9/1989 |
| 16-22-213-016-0000 16-13-104-020-0000 16-23-104-020-0000 16-23-306-004-0000 16-23-100-007-0000 16-23-100-007-0000 16-23-101-003-0000 16-23-101-003-0000 16-23-101-003-0000 16-13-101-003-0000 16-13-411-030-0000 16-13-411-030-0000 16-13-411-030-0000 16-13-411-030-0000 16-22-109-003-0000 16-22-109-003-0000 16-22-109-003-0000 16-23-101-011-0000 16-13-300-016-0000 16-13-300-016-0000 16-13-300-016-0000 16-23-101-0000 16-23-101-0000 16-23-101-0000 16-23-101-0000 16-23-101-0000 16-23-101-0000 16-23-309-017-0000 16-23-229-029-0000 16-23-229-029-0000 16-24-101-042-0000 16-23-101-0000 16-24-101-042-0000 16-23-101-0000 16-24-101-0000 16-23-101-0000 16-24-101-0000 16-23-101-0000 16-24-101-0000 16-24-101-0000 16-24-101-0000 16-24-101-0000 16-24-101-0000 16-24-101-0000 16-23-101-0000 | 3544 W DOUGLAS BLVD 1338 S KARLOV AVE 3412 W FLOURNOY ST 1216 S LAWNDALE AVE 1611 S LAWNDALE AVE 1611 S LAWNDALE AVE 1611 S LAWNDALE AVE 1637 W DOUGLAS BLVD 1234 S HARDING AVE 1511 S KEELER AVE 3921 W ROOSEVELT RD 3551 W LEXINGTON ST 720 S KARLOV AVE 1409 S KILBOURN AVE 1245 S KEELER AVE 1219 S KARLOV AVE 1217 S TROY ST 4709 W HARRISON ST 4709 W HARRISON ST 4709 W HARRISON ST 1604 S PULASKI RD 3947 W ROOSEVELT RD 3853 W FLOURNOY ST 1222 S AVERS AVE 1245 S INDEPENDENCE BLVD 2111 S PULASKI RD 1847 S HARDING AVE 1555 S CHRISTIANA AVE 1256 S ALBANY AVE 1550 S KEDZIE AVE 1336 W 1511 PL 1300 S HARDING AVE | Owned by City | RT-4 RT-4 RT-4 RT-4 RT-4 RT-4 RT-4 RT-4 | 24 NORTH LAWNDALE 24 NORTH LAWNDALE 24 RAST GARFIELD PARK 24 NORTH LAWNDALE 24 WEST GARFIELD PARK 24 WEST GARFIELD PARK 24 WEST GARFIELD PARK 24 NORTH LAWNDALE | Verified Verified Verified Verified Verified Partially Verified Partially Verified Unverified | 5/28/1998 - 11/14/1989 - 11/12/12001 - 3/31/1977 9/22/2000 - 11/9/1989 |
| 16-22-213-016-0000 16-14-401-033-0000 16-23-104-020-0000 16-23-306-004-0000 16-23-306-004-0000 16-23-120-007-00000 16-23-101-003-00000 16-22-227-006-0000 16-14-408-003-0000 16-15-411-030-00000 16-15-411-030-00000 16-15-411-030-00000 16-15-411-030-00000 16-15-411-030-00000 16-15-411-00000000000000000000000000000000 | 3544 W DOUGLAS BLVD 1338 S KARLOV AVE 3412 W FLOURNOY ST 1216 S LAWNDALE AVE 1611 S LAWNDALE AVE 1611 S LAWNDALE AVE 1637 W DOUGLAS BLVD 1234 S HARDING AVE 1511 S KEELER AVE 3921 W ROOSEVELT RD 4257 W ROOSEVELT RD 4257 W ROOSEVELT RD 4257 W ROOSEVELT RD 4258 W ROOSEVELT RD 4251 W RACHOV AVE 1254 S KARLOV AVE 1254 S KARLOV AVE 1254 S KARLOV AVE 1219 S KARLOV AVE 1219 S KARLOV ST 4709 W HARRISON ST 4709 W HARRISON ST 4709 W HARRISON ST 4708 W FLOURNOY ST 1604 S PULASKI RD 3853 W FLOURNOY ST 1225 S AVES AVE 1225 S INDEPENDENCE BLVD 2111 S PULASKI RD 1847 S HARDING AVE 1555 S CHRISTIANA AVE 1255 S CHRISTIANA AVE 1256 S ALBANY AVE 1330 S KED2IE AVE 1330 S HARDING AVE 13634 S PULASKI RD | Owned by City | RT-4 RT-4 RT-4 RT-4 RT-4 RT-4 RT-4 B3-2 CT-2 RT-4 RS-3 RT-4 RT-4 RM-5 M1-2 B3-2 B3-2 RT-4 RT-4 RT-4 RT-4 RT-4 RT-4 RT-5 M1-2 RT-6 RT-7 RT-7 RT-7 RT-7 RT-8 RT-1 RT-1 RT-1 RT-1 RT-1 RT-1 RT-1 RT-1 | 24 NORTH LAWNDALE 24 NORTH LAWNDALE 24 RAST GARFIELD PARK 24 NORTH LAWNDALE | Verified Verified Verified Verified Verified Partially Verified Partially Verified Unverified | 5/28/1998 - 11/14/1989 - 11/12/2001 - 3/31/1977 - 9/22/2000 - 11/9/1989 |
| 16-22-213-016-0000 16-13-104-020-0000 16-23-104-020-0000 16-23-306-004-0000 16-23-120-007-0000 16-23-100-030-0000 16-22-227-006-0000 16-23-101-003-00000 16-13-11-030-0000 16-13-11-030-0000 16-15-11-030-0000 16-15-11-030-0000 16-15-11-030-0000 16-15-11-00000 16-15-11-00000 16-15-11-00000 16-15-100000 16-15-000000 16-15-0000000000000000000000000000000000 | 3544 W DOUGLAS BLVD 1338 S KARLOV AVE 3412 W FLOURNOY ST 1216 S LAWNDALE AVE 1611 S LAWNDALE AVE 1611 S LAWNDALE AVE 1611 S LAWNDALE AVE 1611 S LAWNDALE AVE 1511 S KEELER AVE 1511 S KEELER AVE 1511 S KEELER AVE 1521 W ROOSEVELT RD 3551 W LEXINGTON ST 720 S KARLOV AVE 1409 S KILBOURN AVE 1409 S KILBOURN AVE 1219 S KARLOV AVE 1217 S TROY ST 4709 W HARRISON ST 4709 W HARRISON ST 4709 W HARRISON ST 1604 S PULASKI RD 3854 W FLOURNOY ST 1622 S AVERS AVE 1222 S AVERS AVE 1225 S INDEPENDENCE BLVD 2111 S PULASKI RD 1847 S HARDING AVE 1530 S KEDZIE AVE 1530 S KEDZIE AVE 1530 S HARDING AVE 1530 S HARDING AVE 1530 S HARDING AVE | Owned by City | RT-4 RT-4 RT-4 RT-4 RT-4 RT-4 RT-4 RT-4 | 24 NORTH LAWNDALE 24 NORTH LAWNDALE 24 RAST GARFIELD PARK 24 NORTH LAWNDALE 24 PAST GARFIELD PARK 24 WEST GARFIELD PARK 24 WEST GARFIELD PARK 24 NORTH LAWNDALE | Verified Verified Verified Verified Verified Verified Verified Partially Verified Unverified | 5/28/1998 - 11/14/1989 - 11/12/12001 - 3/31/1977 9/22/2000 - 11/9/1989 |
| 16-22-213-016-0000 16-14-401-033-0000 16-23-104-020-0000 16-23-306-004-0000 16-23-306-004-0000 16-23-120-007-00000 16-23-101-003-00000 16-22-227-006-0000 16-14-408-003-0000 16-15-411-030-00000 16-15-411-030-00000 16-15-411-030-00000 16-15-411-030-00000 16-15-411-030-00000 16-15-411-00000000000000000000000000000000 | 3544 W DOUGLAS BLVD 1338 S KARLOV AVE 3412 W FLOURNOY ST 1216 S LAWNDALE AVE 1611 S LAWNDALE AVE 1611 S LAWNDALE AVE 1637 W DOUGLAS BLVD 1234 S HARDING AVE 1511 S KEELER AVE 3921 W ROOSEVELT RD 4257 W ROOSEVELT RD 4257 W ROOSEVELT RD 4257 W ROOSEVELT RD 4258 W ROOSEVELT RD 4251 W RACHOV AVE 1254 S KARLOV AVE 1254 S KARLOV AVE 1254 S KARLOV AVE 1219 S KARLOV AVE 1219 S KARLOV ST 4709 W HARRISON ST 4709 W HARRISON ST 4709 W HARRISON ST 4708 W FLOURNOY ST 1604 S PULASKI RD 3853 W FLOURNOY ST 1225 S AVES AVE 1225 S INDEPENDENCE BLVD 2111 S PULASKI RD 1847 S HARDING AVE 1555 S CHRISTIANA AVE 1255 S CHRISTIANA AVE 1256 S ALBANY AVE 1330 S KED2IE AVE 1330 S HARDING AVE 13634 S PULASKI RD | Owned by City | RT-4 RT-4 RT-4 RT-4 RT-4 RT-4 RT-4 B3-2 CT-2 RT-4 RS-3 RT-4 RT-4 RM-5 M1-2 B3-2 B3-2 RT-4 RT-4 RT-4 RT-4 RT-4 RT-4 RT-5 M1-2 RT-6 RT-7 RT-7 RT-7 RT-7 RT-8 RT-1 RT-1 RT-1 RT-1 RT-1 RT-1 RT-1 RT-1 | 24 NORTH LAWNDALE 24 NORTH LAWNDALE 24 RAST GARFIELD PARK 24 NORTH LAWNDALE | Verified Verified Verified Verified Verified Partially Verified Partially Verified Unverified | 5/28/1998 - 11/14/1989 - 11/12/12001 - 3/31/1977 9/22/2000 - 11/9/1989 |
| 16-22-213-016-0000 16-13-104-020-0000 16-23-104-020-0000 16-23-306-004-0000 16-23-120-007-0000 16-23-100-030-0000 16-22-227-006-0000 16-23-101-003-00000 16-13-11-030-0000 16-13-11-030-0000 16-15-11-030-0000 16-15-11-030-0000 16-15-11-030-0000 16-15-11-00000 16-15-11-00000 16-15-11-00000 16-15-100000 16-15-000000 16-15-0000000000000000000000000000000000 | 3544 W DOUGLAS BLVD 1338 S KARLOV AVE 3412 W FLOURNOY ST 1216 S LAWNDALE AVE 1611 S LAWNDALE AVE 1611 S LAWNDALE AVE 1611 S LAWNDALE AVE 1611 S LAWNDALE AVE 1511 S KEELER AVE 1511 S KEELER AVE 1511 S KEELER AVE 1521 W ROOSEVELT RD 3551 W LEXINGTON ST 720 S KARLOV AVE 1409 S KILBOURN AVE 1409 S KILBOURN AVE 1219 S KARLOV AVE 1217 S TROY ST 4709 W HARRISON ST 4709 W HARRISON ST 4709 W HARRISON ST 1604 S PULASKI RD 3854 W FLOURNOY ST 1622 S AVERS AVE 1222 S AVERS AVE 1225 S INDEPENDENCE BLVD 2111 S PULASKI RD 1847 S HARDING AVE 1530 S KEDZIE AVE 1530 S KEDZIE AVE 1530 S HARDING AVE 1530 S HARDING AVE 1530 S HARDING AVE | Owned by City | RT-4 RT-4 RT-4 RT-4 RT-4 RT-4 RT-4 RT-4 | 24 NORTH LAWNDALE 24 NORTH LAWNDALE 24 RAST GARFIELD PARK 24 NORTH LAWNDALE 24 PAST GARFIELD PARK 24 WEST GARFIELD PARK 24 WEST GARFIELD PARK 24 NORTH LAWNDALE | Verified Verified Verified Verified Verified Verified Verified Partially Verified Unverified | 5/28/1998 - 11/14/1989 - 11/12/12001 - 3/31/1977 9/22/2000 - 11/9/1989 |
| 16-22-213-016-0000 16-13-104-020-0000 16-23-306-004-0000 16-23-306-004-0000 16-23-120-007-0000 16-23-120-007-0000 16-23-22-70-00000 16-23-202-045-0000 16-13-413-006-0000 16-15-413-006-0000 16-15-413-006-0000 16-15-413-006-0000 16-15-413-006-0000 16-15-413-006-0000 16-15-413-006-0000 16-22-109-003-00000 16-22-109-003-00000 16-23-101-00000 16-23-100-005-00000 16-23-100-005-00000 16-23-100-005-00000 16-23-100-005-00000 16-23-100-005-00000 16-23-100-005-00000 16-23-100-005-00000 16-23-100-005-00000 16-23-100-005-000000 16-23-100-005-000000 16-23-100-005-000000000000000000000000000000 | 3544 W DOUGLAS BLVD 1338 S KARLOV AVE 3412 W FLOURNOY ST 1216 S LAWNDALE AVE 1611 S LAWNDALE AVE 1611 S LAWNDALE AVE 1637 W DOUGLAS BLVD 1234 S HARDING AVE 1511 S KEELER AVE 3921 W ROOSEVELT RD 3551 W LEXINGTON ST 720 S KARLOV AVE 733 S KARLOV AVE 1249 S KARLOV AVE 1254 S KEELER AVE 1219 S KARLOV AVE 1254 S KEELER AVE 1219 S KARLOV ST 4709 W HARRISON ST 4709 W HARRISON ST 4709 W HOURNOY ST 1604 S PULASKI RD 3853 W FLOURNOY ST 1225 S AVERS AVE 1245 S INDEPENDENCE BLVD 1211 S PULASKI RD 1847 S HARDING AVE 1555 S CHRISTIANA AVE 1256 S ALBANY AVE 1350 K BEDZIE AVE 1316 W 15TH PL 1300 S HARDING AVE 1535 S KEDZIE AVE 1316 W 15TH PL 1300 S HARDING AVE 1534 S FULASKI RD 1537 S KLIDARE AVE 1545 S KILDARE AVE 1545 S KILDARE AVE | Owned by City | RT-4 RT-4 RT-4 RT-4 RT-4 RT-4 RT-4 RT-4 | 24 NORTH LAWNDALE 24 NORTH LAWNDALE 24 RAST GARFIELD PARK 24 NORTH LAWNDALE 24 RAST GARFIELD PARK 24 WEST GARFIELD PARK 24 WEST GARFIELD PARK 24 WEST GARFIELD PARK 24 NORTH LAWNDALE | Verified Verified Verified Verified Verified Verified Partially Verified Verified Unverified | 5/28/1998 - 11/14/1989 - 11/12/12001 - 3/31/1977 9/22/2000 - 11/9/1989 |
| 16-22-213-016-0000 16-13-104-020-0000 16-23-104-020-0000 16-23-306-004-0000 16-23-120-007-0000 16-23-120-007-0000 16-23-101-003-00000 16-23-101-003-00000 16-13-411-030-0000 16-13-411-030-0000 16-15-411-030-0000 16-15-411-030-0000 16-15-411-00000 16-15-13-00000 16-15-101-00000 16-15-300-0000 16-22-109-0000 16-23-100-00000 16-15-300-016-00000 16-15-300-016-00000 16-15-300-016-00000 16-15-300-016-00000 16-23-107-00000 16-23-107-00000 16-23-107-00000 16-23-107-00000 16-23-107-00000 16-23-107-00000 16-23-107-00000 16-23-107-00000 16-23-107-00000 16-23-107-00000 16-23-107-00000 16-23-107-00000 16-23-107-00000 16-23-107-00000 16-23-107-00000 16-23-107-00000 16-23-107-00000 16-23-107-00000 16-23-107-00000 16-23-107-00000 16-23-107-00000 16-23-107-00000 16-23-107-00000 16-23-107-00000 16-23-107-00000 16-23-107-00000 16-23-107-00000 16-23-107-00000 16-23-107-00000 16-23-107-00000 16-23-107-00000 16-23-107-00000 16-23-107-00000 16-23-107-00000 16-23-107-00000 16-23-107-00000 16-23-107-00000 16-23-107-00000 16-23-107-00000 16-23-107-00000 16-23-107-00000 16-23-107-00000 16-23-107-00000 16-23-107-00000 16-23-107-00000 16-23-107-00000 16-23-107-00000 16-23-107-00000 16-23-107-00000 | 3544 W DOUGLAS BLVD 1338 S KARLOV AVE 3412 W FLOURNOY ST 1216 S LAWNDALE AVE 1611 S LAWNDALE AVE 1611 S LAWNDALE AVE 1611 S LAWNDALE AVE 1611 S LAWNDALE AVE 1511 S KEELER AVE 1511 S KEELER AVE 1511 S KEELER AVE 1511 S KEELER AVE 1512 S KARLOV AVE 1409 S KILBOURN AVE 1409 S KARLOV AVE 1409 S KARLOV AVE 1219 S KARLOV AVE 1217 S TROY ST 4709 W HARRISON ST 4709 W HARRISON ST 4709 W HARRISON ST 1604 S PULASKI RD 3874 W FLOURNOY ST 1622 S AVERS AVE 1222 S AVERS AVE 1225 S NIDEPENDENCE BLVD 2111 S PULASKI RD 1847 S HARDING AVE 1555 S CHRISTIANA AVE 1256 S ALBANY AVE 1530 S KEDZIE AVE 1316 W 15TH PL 1300 S HARDING AVE 1531 S KILDARE AVE 1534 S KILDARE AVE 1545 S KILDARE AVE | Owned by City | RT-4 RT-4 RT-4 RT-4 RT-4 RT-4 RT-4 RT-4 | 24 NORTH LAWNDALE 24 NORTH LAW | Verified Verified Verified Verified Verified Verified Verified Verified Partially Verified Unverified | 5/28/1998 - 11/14/1989 - 11/12/12001 - 3/31/1977 9/22/2000 - 11/9/1989 |
| 16-22-213-016-0000 16-13-104-020-0000 16-23-104-020-0000 16-23-306-004-0000 16-23-100-007-0000 16-23-120-007-0000 16-23-120-007-0000 16-23-101-003-0000 16-23-101-003-0000 16-23-101-003-0000 16-13-411-030-0000 16-13-411-030-0000 16-13-411-030-0000 16-13-411-030-0000 16-22-109-003-0000 16-22-109-003-0000 16-22-109-003-0000 16-23-101-0000 16-23-101-0000 16-23-101-0000 16-23-101-0000 16-23-101-0000 16-23-101-0000 16-23-101-0000 16-23-101-0000 16-23-101-0000 16-23-101-0000 16-23-101-0000 16-23-101-0000 16-23-101-0000 16-23-101-0000 16-23-101-0000 16-23-101-0000 16-23-101-0000 16-23-101-0000 16-23-101-0000 16-23-101-0000 16-23-101-0000 16-23-101-0000 16-23-101-0000 16-23-101-0000 16-23-101-0000 16-23-101-0000 16-23-101-0000 16-23-101-0000 16-23-101-0000 16-23-101-0000 16-23-101-0000 16-23-101-0000 16-23-101-0000 16-23-101-0000 16-23-101-0000 16-23-101-0000 16-23-101-0000 16-23-101-0000 16-23-101-0000 16-23-101-0000 | 3544 W DOUGLAS BLVD 1338 S KARLOV AVE 3412 W FLOURNOY ST 1216 S LAWNDALE AVE 1611 S LAWNDALE AVE 1611 S LAWNDALE AVE 1637 W DOUGLAS BLVD 1234 S HARDING AVE 1511 S KEELER AVE 3921 W ROOSEVELT RD 4257 W ROOSEVELT RD 4257 W ROOSEVELT RD 4257 W ROOSEVELT RD 4258 W ROOSEVELT RD 4258 W ROOSEVELT RD 4258 W ROOSEVELT RD 4258 W ROOSEVELT RD 4259 W ROOSEVELT RD 4259 W ROOSEVELT RD 4259 S KARLOV AVE 1249 S KARLOV AVE 1254 S KEELER AVE 1219 S KARLOV ST 4708 W HARRISON ST 4708 W FLOURNOY ST 1604 S PULASKI RD 3947 W ROOSEVELT RD 3853 W FLOURNOY ST 1222 S AVERS AVE 1245 S INDEPENDENCE BLVD 1211 S PULASKI RD 1847 S HARDING AVE 1550 S CHRISTIANA AVE 1550 S CHRISTIANA AVE 1550 S KEDZIE AVE 1316 W 15TH PL 1300 S HARDING AVE 1634 S PULASKI RD 1517 S KILDARE AVE 1541 S KILDARE AVE 1541 S KILDARE AVE 1538 S TRIPP AVE | Owned by City | RT-4 RT-4 RT-4 RT-4 RT-4 RT-4 RT-4 RT-4 | 24 NORTH LAWNDALE | Verified Verified Verified Verified Verified Verified Partially Verified Verified Partially Verified Unverified | 5/28/1998 - 11/14/1989 - 11/12/12001 - 3/31/1977 9/22/2000 - 11/9/1989 |
| 16-22-213-016-0000 16-13-104-020-0000 16-23-306-004-0000 16-23-306-004-0000 16-23-100-007-0000 16-23-100-007-0000 16-23-22-27-006-0000 16-23-202-045-0000 16-13-413-006-0000 16-15-413-006-0000 16-15-413-006-0000 16-15-413-006-0000 16-15-413-006-0000 16-15-413-006-0000 16-15-413-006-0000 16-15-413-006-0000 16-15-413-006-0000 16-15-30-007-00000 16-15-30-007-00000 16-15-30-007-00000 16-15-30-007-00000 16-23-107-007-00000 16-23-107-007-00000 16-23-107-007-00000 16-23-107-007-00000 16-23-107-007-00000 16-23-107-007-00000 16-23-107-007-00000 16-23-107-007-00000 16-23-107-007-00000 16-23-107-007-00000 16-23-107-007-00000 16-23-107-007-00000 16-23-107-007-00000 16-23-107-007-00000 16-23-107-007-00000 16-23-107-007-00000 16-23-107-00000 16-23-225-015-00000 16-22-225-015-00000 16-22-225-015-00000 16-22-225-015-00000 16-22-225-018-00000 16-22-225-018-00000 16-22-225-018-00000 16-22-225-018-00000 16-22-225-018-00000 16-22-225-018-00000 16-22-225-018-00000 16-22-225-018-00000 16-22-225-018-00000 16-22-225-018-00000 16-22-225-018-00000 16-22-225-018-00000 16-22-225-018-00000 16-22-225-018-00000 16-22-225-018-00000 16-22-225-018-00000 16-22-225-018-00000 16-22-225-018-00000 16-22-225-018-00000 16-22-225-018-00000 16-22-225-018-00000 16-22-225-018-00000 16-22-225-018-00000 16-22-225-018-00000 16-22-225-018-00000 | 3544 W DOUGLAS BLVD 1338 S KARLOV AVE 3412 W FLOURNOY ST 1216 S LAWNDALE AVE 1611 S LAWNDALE AVE 1611 S LAWNDALE AVE 1637 W DOUGLAS BLVD 1234 S HARDING AVE 1511 S KEELER AVE 3921 W ROOSEVELT RD 3551 W LEXINGTON ST 720 S KARLOV AVE 733 S KARLOV AVE 1249 S KARLOV AVE 1254 S KEELER AVE 1219 S KARLOV AVE 1254 S KEELER AVE 1219 S KARLOV AVE 1275 TROY ST 4709 W HARRISON ST 4709 W HARRISON ST 4708 W FLOURNOY ST 1604 S PULASKI RD 3847 W FLOURNOY ST 1225 S AVERS AVE 1245 S INDEPENDENCE BLVD 1211 S PULASKI RD 1847 S HARDING AVE 1555 S CHRISTIANA AVE 1556 S ALBANY AVE 1360 W 15TH PL 1300 S HARDING AVE 1316 W 15TH PL 1300 S HARDING AVE 1541 S KILDARE AVE 1545 S KILDARE AVE 1545 S KILDARE AVE 1545 S KILDARE AVE 1545 S KILDARE AVE 1541 S KILDARE AVE | Owned by City | RT-4 RT-4 RT-4 RT-4 RT-4 RT-4 RT-4 RT-4 | 24 NORTH LAWNDALE 24 NORTH LAWNDALE 24 RAST GARFIELD PARK 24 NORTH LAWNDALE 24 RAST GARFIELD PARK 24 WEST GARFIELD PARK 24 WEST GARFIELD PARK 24 WEST GARFIELD PARK 24 NORTH LAWNDALE 24 NORTH L | Verified Verified Verified Verified Verified Verified Verified Partially Verified Unverified | 5/28/1998 - 11/14/1989 - 11/12/12001 - 3/31/1977 9/22/2000 - 11/9/1989 |
| 16-22-213-016-0000 16-13-104-020-0000 16-23-306-004-0000 16-23-306-004-0000 16-23-120-007-0000 16-23-120-007-0000 16-23-101-003-00000 16-23-101-003-00000 16-13-101-003-00000 16-13-101-003-00000 16-15-113-006-0000 16-15-113-006-0000 16-15-113-006-0000 16-15-113-006-0000 16-15-100-0000 16-15-300-016-00000 16-15-300-016-00000 16-15-300-016-00000 16-15-300-016-00000 16-13-300-017-0000000000000000000000000000 | 3544 W DOUGLAS BLVD 1338 S KARLOV AVE 3412 W FLOURNOY ST 1216 S LAWNDALE AVE 1611 S LAWNDALE AVE 1611 S LAWNDALE AVE 1611 S LAWNDALE AVE 1611 S LAWNDALE AVE 1511 S KEELER AVE 1511 S KEELER AVE 1511 S KEELER AVE 1511 S KEELER AVE 1512 S KARLOV AVE 1409 S KILBOURN AVE 1409 S KILBOURN AVE 1295 S KARLOV AVE 1217 S TROY ST 1604 S PULASKI RD 3947 W ROOSEVELT RD 3853 W FLOURNOY ST 1622 S AVERS AVE 1222 S AVERS AVE 1225 S NEDEPENDENCE BLVD 2111 S PULASKI RD 1847 S HARDING AVE 1530 S KEDZIE AVE 1530 S KEDZIE AVE 1530 S KEDZIE AVE 1530 S HARDING AVE 1530 S HARDING AVE 1541 S KILDARE AVE 1541 S KILDARE AVE 1541 S KILDARE AVE 1545 S KILDARE AVE | Owned by City | RT-4 RT-4 RT-4 RT-4 RT-4 RT-4 RT-4 RT-4 | 24 NORTH LAWNDALE 24 NORTH LAW | Verified Verified Verified Verified Verified Verified Verified Partially Verified Unverified | 5/28/1998 - 11/14/1989 - 11/12/2001 - 3/31/1977 - 9/22/2000 - 11/9/1989 |
| 16-22-213-016-0000 16-13-104-020-0000 16-23-104-020-0000 16-23-306-004-0000 16-23-120-007-0000 16-23-120-007-0000 16-23-120-007-0000 16-23-101-003-0000 16-23-101-003-0000 16-13-101-003-0000 16-13-11-030-0000 16-13-11-030-0000 16-13-11-030-0000 16-13-11-00000 16-13-101-00000 16-13-101-00000 16-13-300-010-0000 16-13-300-010-0000 16-13-300-010-0000 16-13-300-010-0000 16-13-300-010-0000 16-13-300-010-0000 16-23-102-0000 16-23-102-0000 16-23-102-0000 16-23-102-0000 16-23-102-0000 16-23-102-0000 16-23-102-0000 16-23-102-0000 16-23-102-0000 16-23-102-0000 16-23-102-0000 16-23-102-0000 16-23-102-0000 16-23-102-0000 16-23-102-0000 16-23-102-0000 16-23-102-0000 16-23-102-0000 16-23-102-0000 16-23-102-0000 16-22-102-0000 16-22-102-0000 16-22-102-0000 16-22-102-0000 16-22-102-0000 16-22-11-02-0000 16-23-11-023-0000 16-23-11-023-0000 16-23-11-023-0000 | 3544 W DOUGLAS BLVD 1338 S KARLOV AVE 3412 W FLOURNOY ST 1216 S LAWNDALE AVE 1611 S LAWNDALE AVE 1611 S LAWNDALE AVE 1637 W DOUGLAS BLVD 1234 S HARDING AVE 1511 S KEELER AVE 3921 W ROOSEVELT RD 4257 W ROOSEVELT RD 4257 W ROOSEVELT RD 4257 W ROOSEVELT RD 4258 W ROOSEVELT RD 4258 W ROOSEVELT RD 4258 W ROOSEVELT RD 4258 KARLOV AVE 1239 S KARLOV AVE 1249 S KARLOV AVE 1254 S KEELER AVE 1219 S KARLOV AVE 1219 S KARLOV AVE 1219 S KARLOV AVE 1219 S TROY ST 4709 W HARRISON ST 4708 W FLOURNOY ST 1604 S PULASKI RD 3947 W ROOSEVELT RD 3853 W FLOURNOY ST 1222 S AVERS AVE 1245 S INDEPENDENCE BLVD 1211 S PULASKI RD 1847 S HARDING AVE 1555 S CHRISTIANA AVE 1556 S ALBANY AVE 1530 S KEDZIE AVE 1316 W 15TH PL 1300 S HARDING AVE 1541 S KILDARE AVE 1545 S KILDARE AVE 1538 S TRIPP AVE 1414 S KEDVALE AVE 3526 W ROOSEVELT RD 3652 W 16TH ST 825 S KILDARE AVE | Owned by City | RT-4 RT-4 RT-4 RT-4 RT-4 RT-4 RT-4 RT-3 RT-4 RT-5 RT-4 RT-5 RT-4 RT-5 RT-4 RT-4 RT-5 RT-4 RT-4 RT-5 RT-4 RT-4 RT-4 RT-4 RT-4 RT-4 RT-4 RT-4 | 24 NORTH LAWNDALE 24 NORTH LAW | Verified Verified Verified Verified Verified Verified Partially Verified Unverified | 5/28/1998 - 11/14/1989 - 11/12/12001 - 3/31/1977 9/22/2000 - 11/9/1989 |
| 16-22-213-016-0000 16-13-104-020-0000 16-23-306-004-0000 16-23-306-004-0000 16-23-120-007-0000 16-23-120-007-0000 16-23-22-27-006-0000 16-13-413-006-0000 16-13-413-006-0000 16-15-413-006-0000 16-15-413-006-0000 16-15-413-006-0000 16-15-413-006-0000 16-15-413-006-0000 16-15-413-006-0000 16-15-13-00-016-0000 16-15-30-0016-0000 16-15-30-0016-0000 16-15-30-0016-0000 16-13-30-0016-0000 16-23-317-005-0000 16-23-317-005-0000 16-23-317-005-0000 16-23-317-005-0000 16-23-317-005-0000 16-23-317-005-0000 16-23-317-017-0000 16-23-317-017-0000 16-23-317-017-0000 16-23-225-016-0000 16-22-225-016-0000 16-22-225-016-0000 16-22-225-016-0000 16-22-225-016-0000 16-22-225-016-0000 16-22-225-018-0000 16-22-219-023-0000 16-23-128-03-0000 16-23-128-03-0000 16-23-128-03-0000 16-23-128-03-0000 16-23-128-03-0000 16-23-131-03-00000 16-23-131-03-00000 16-23-138-03-00000 16-23-138-03-00000 16-23-138-03-00000 16-23-138-03-00000 16-23-138-03-00000 16-23-138-03-00000 16-23-138-03-00000 16-23-138-03-00000 16-23-138-03-00000 | 3544 W DOUGLAS BLVD 1338 S KARLOV AVE 3412 W FLOURNOY ST 1216 S LAWNDALE AVE 1611 S LAWNDALE AVE 1611 S LAWNDALE AVE 1611 S LAWNDALE AVE 1637 W DOUGLAS BLVD 1234 S HARDING AVE 1511 S KEELER AVE 3921 W ROOSEVELT RD 3551 W LEXINGTON ST 720 S KARLOV AVE 733 S KARLOV AVE 1249 S KARLOV AVE 1254 S KEELER AVE 1219 S KARLOV AVE 1254 S KEELER AVE 1219 S KARLOV AVE 1245 S KORLOV AVE 1254 S WELDENG ST 4709 W HARRISON ST 4709 W HARRISON ST 4709 W HOURNOY ST 1604 S PULASKI RD 3843 W FLOURNOY ST 1225 S AVERS AVE 1245 S INDEPENDENCE BLVD 1211 S PULASKI RD 1847 S HARDING AVE 1555 S CHRISTIANA AVE 1256 S ALBANY AVE 1360 W 15TH PL 1300 S HARDING AVE 1513 S KEDZIE AVE 1316 W 15TH PL 1310 S HARDING AVE 1541 S KILDARE AVE 1541 S KILDARE AVE 1545 S KILDARE AVE | Owned by City | RT-4 RT-4 RT-4 RT-4 RT-4 RT-4 RT-4 RT-3 RT-4 RT-4 RT-4 RT-4 RT-4 RT-4 RT-4 RT-4 | 24 NORTH LAWNDALE 24 NORTH LAWNDALE 24 RAST GARFIELD PARK 24 NORTH LAWNDALE 24 RAST GARFIELD PARK 24 WEST GARFIELD PARK 24 WEST GARFIELD PARK 24 WEST GARFIELD PARK 24 NORTH LAWNDALE 24 NORTH L | Verified Verified Verified Verified Verified Verified Verified Partially Verified Verified Unverified | 5/28/1998 - 11/14/1989 - 11/12/2001 - 3/31/1977 - 9/22/2000 - 11/9/1989 |
| 16-22-213-016-0000 16-13-104-020-0000 16-23-104-020-0000 16-23-306-004-0000 16-23-120-007-0000 16-23-120-007-0000 16-23-120-007-0000 16-23-101-003-0000 16-23-101-003-0000 16-13-101-003-0000 16-13-11-030-0000 16-13-11-030-0000 16-13-11-030-0000 16-13-11-00000 16-13-101-00000 16-13-101-00000 16-13-300-010-0000 16-13-300-010-0000 16-13-300-010-0000 16-13-300-010-0000 16-13-300-010-0000 16-13-300-010-0000 16-23-102-0000 16-23-102-0000 16-23-102-0000 16-23-102-0000 16-23-102-0000 16-23-102-0000 16-23-102-0000 16-23-102-0000 16-23-102-0000 16-23-102-0000 16-23-102-0000 16-23-102-0000 16-23-102-0000 16-23-102-0000 16-23-102-0000 16-23-102-0000 16-23-102-0000 16-23-102-0000 16-23-102-0000 16-23-102-0000 16-22-102-0000 16-22-102-0000 16-22-102-0000 16-22-102-0000 16-22-102-0000 16-22-11-02-0000 16-23-11-023-0000 16-23-11-023-0000 16-23-11-023-0000 | 3544 W DOUGLAS BLVD 1338 S KARLOV AVE 3412 W FLOURNOY ST 1216 S LAWNDALE AVE 1611 S LAWNDALE AVE 1611 S LAWNDALE AVE 1637 W DOUGLAS BLVD 1234 S HARDING AVE 1511 S KEELER AVE 3921 W ROOSEVELT RD 4257 W ROOSEVELT RD 4257 W ROOSEVELT RD 4257 W ROOSEVELT RD 4258 W ROOSEVELT RD 4258 W ROOSEVELT RD 4258 W ROOSEVELT RD 4258 KARLOV AVE 1239 S KARLOV AVE 1249 S KARLOV AVE 1254 S KEELER AVE 1219 S KARLOV AVE 1219 S KARLOV AVE 1219 S KARLOV AVE 1219 S TROY ST 4709 W HARRISON ST 4708 W FLOURNOY ST 1604 S PULASKI RD 3947 W ROOSEVELT RD 3853 W FLOURNOY ST 1222 S AVERS AVE 1245 S INDEPENDENCE BLVD 1211 S PULASKI RD 1847 S HARDING AVE 1555 S CHRISTIANA AVE 1556 S ALBANY AVE 1530 S KEDZIE AVE 1316 W 15TH PL 1300 S HARDING AVE 1541 S KILDARE AVE 1545 S KILDARE AVE 1538 S TRIPP AVE 1414 S KEDVALE AVE 3526 W ROOSEVELT RD 3652 W 16TH ST 825 S KILDARE AVE | Owned by City | RT-4 RT-4 RT-4 RT-4 RT-4 RT-4 RT-4 RT-3 RT-4 RT-5 RT-4 RT-5 RT-4 RT-5 RT-4 RT-4 RT-5 RT-4 RT-4 RT-5 RT-4 RT-4 RT-4 RT-4 RT-4 RT-4 RT-4 RT-4 | 24 NORTH LAWNDALE 24 NORTH LAW | Verified Verified Verified Verified Verified Verified Partially Verified Unverified | 5/28/1998 - 11/14/1989 - 11/12/12001 - 3/31/1977 9/22/2000 - 11/9/1989 |
| 16-22-213-016-0000 16-13-104-020-0000 16-23-306-004-0000 16-23-306-004-0000 16-23-120-007-0000 16-23-120-007-0000 16-23-101-003-00000 16-23-101-003-00000 16-13-101-003-00000 16-13-101-003-00000 16-15-411-030-00000 16-15-411-030-00000 16-15-411-030-00000 16-15-411-030-00000 16-15-300-00000 16-15-300-00000 16-15-300-00000000000000000000000000000000 | 3544 W DOUGLAS BLVD 1338 S KARLOV AVE 1318 S KARLOV AVE 3412 W FLOURNOY ST 1216 S LAWNDALE AVE 1611 S LAWNDALE AVE 1611 S LAWNDALE AVE 1611 S LAWNDALE AVE 1611 S LAWNDALE AVE 1511 S KEELER AVE 1511 S KEELER AVE 1511 S KEELER AVE 1511 S KEELER AVE 1295 S KARLOV AVE 1409 S KILBOURN AVE 1409 S KILBOURN AVE 1254 S KEELER AVE 1219 S KARLOV AVE 1217 S TROY ST 1604 S PULASKI RD 3947 W ROOSEVELT RD 3853 W FLOURNOY ST 1622 S AVERS AVE 1222 S AVERS AVE 1225 S NEDEPENDENCE BLVD 2111 S PULASKI RD 1847 S HARDING AVE 1530 S KEDZIE AVE 1530 S KEDZIE AVE 1530 S HARDING AVE 1530 S HARDING AVE 1531 S KILDARE AVE 1541 S KILDARE AVE 1541 S KILDARE AVE 1545 S KILDARE AVE 1541 S KILDARE AVE 1541 S KILDARE AVE 1541 S KILDARE AVE 1542 S KILDARE AVE 1543 S KILDARE AVE 1541 S KODSVELT RD 3652 W 16TH ST 325 S KILDARE AVE 1541 S KILDARE AVE 1543 S KILDARE AVE 1541 S KODSVELT RD 3652 W 16TH ST 325 S KILDARE AVE 1541 S KILDARE AVE 1541 S KILDARE AVE 1541 S KILDARE AVE 1541 S KODSVELT RD 3652 W 16TH ST 325 S KILDARE ROVE 1118 S KOSTNER AVE 1118 S KOSTNER AVE | Owned by City | RT-4 RT-4 RT-4 RT-4 RT-4 RT-4 RT-4 RT-4 | 24 NORTH LAWNDALE 24 NORTH LAWNDALE 24 RAST GARRIELD PARK 24 NORTH LAWNDALE 24 NORTH | Verified Verified Verified Verified Verified Verified Verified Partially Verified Unverified | 5/28/1998 - 11/14/1989 - 11/12/12001 - 3/31/1977 9/22/2000 - 11/9/1989 |
| 16-22-213-016-0000 16-13-104-020-0000 16-23-104-020-0000 16-23-306-004-0000 16-23-100-030-0000 16-23-120-007-0000 16-23-101-003-0000 16-23-101-003-0000 16-23-101-003-0000 16-13-101-003-0000 16-13-11-030-0000 16-13-11-030-0000 16-13-11-030-0000 16-13-11-00000 16-13-101-00000 16-13-300-010-0000 16-13-300-010-0000 16-13-300-010-0000 16-13-300-010-0000 16-13-300-010-0000 16-13-300-010-0000 16-13-300-010-0000 16-13-300-010-0000 16-23-101-0000 16-23-102-0000 16-23-102-0000 16-23-102-0000 16-23-102-0000 16-23-103-0000 16-23-103-0000 16-23-103-0000 16-23-103-0000 16-23-103-0000 16-23-103-0000 16-23-103-0000 16-23-103-0000 16-23-103-0000 16-23-103-0000 16-23-103-0000 16-23-103-0000 16-23-13-0000 16-23-13-0000 16-23-13-0000 16-23-13-0000 16-23-13-0000 16-23-13-00000 16-23-13-00000 16-23-13-00000 16-23-13-00000 16-23-13-00000 16-23-13-00000 16-23-13-00000 16-23-13-00000 16-23-13-00000 16-23-13-00000 16-23-13-00000 | 3544 W DOUGLAS BLVD 1338 S KARLOV AVE 3412 W FLOURNOY ST 1216 S LAWNDALE AVE 1611 S LAWNDALE AVE 1611 S LAWNDALE AVE 1637 W DOUGLAS BLVD 1234 S HARDING AVE 1511 S KEELER AVE 3921 W ROOSEVELT RD 4257 W ROOSEVELT RD 4257 W ROOSEVELT RD 4257 W ROOSEVELT RD 4258 W ROOSEVELT RD 4258 S KARLOV AVE 1239 S KARLOV AVE 1240 S KIRBOURN AVE 1254 S KARLOV AVE 1254 S KARLOV AVE 1219 S TROY ST 4709 W HARRISON ST 4708 W FLOURNOY ST 1604 S PULASKI RD 3947 W ROOSEVELT RD 3853 W FLOURNOY ST 1225 S AUENS AVE 1245 S INDEPENDENCE BLVD 1211 S PULASKI RD 1847 S HARDING AVE 1555 S CHRISTIANA AVE 1550 S ALBANY AVE 1530 S KEDZIE AVE 1316 W 15TH PL 1300 S HARDING AVE 1541 S KILDARE AVE 1545 S KILDARE AVE | Owned by City | RT-4 RT-4 RT-4 RT-4 RT-4 RT-4 RT-4 RT-3 RT-4 RT-5 RT-4 RT-5 RT-4 RT-5 RT-4 RT-5 RT-4 RT-5 RT-4 RT-6 RT-7 RT-7 RT-7 RT-7 RT-7 RT-7 RT-7 RT-7 | 24 NORTH LAWNDALE 24 NORTH LAWNDALE 24 RAST GARFIELD PARK 24 NORTH LAWNDALE 24 NORTH | Verified Verified Verified Verified Verified Verified Partially Verified Verified Partially Verified Unverified | 5/28/1998 - 11/14/1989 - 11/12/12001 - 3/31/1977 9/22/2000 - 11/9/1989 |
| 16-22-213-016-0000 16-13-104-020-0000 16-23-306-004-0000 16-23-306-004-0000 16-23-120-007-0000 16-23-120-007-0000 16-23-22-27-006-0000 16-23-202-045-0000 16-13-413-006-0000 16-15-413-006-0000 16-15-413-006-0000 16-15-413-006-0000 16-15-413-006-0000 16-15-413-006-0000 16-15-413-006-0000 16-15-13-006-0000 16-15-13-006-0000 16-15-300-016-0000 16-15-300-016-0000 16-15-300-016-0000 16-13-309-017-0000 16-23-107-0000 16-23-107-0000 16-23-107-0000 16-23-107-0000 16-23-107-0000 16-23-107-0000 16-23-107-017-0000 16-23-107-017-0000 16-23-107-017-0000 16-23-107-017-0000 16-23-107-017-0000 16-23-107-017-0000 16-23-107-017-0000 16-23-107-017-0000 16-23-107-017-0000 16-23-107-017-0000 16-23-107-017-0000 16-23-107-017-0000 16-23-107-017-0000 16-23-107-017-0000 16-23-107-017-0000 16-23-107-017-0000 16-23-107-017-0000 16-23-107-017-0000 16-23-107-017-0000 16-23-107-017-0000 16-23-107-017-0000 16-23-107-017-0000 16-23-107-017-0000 16-23-107-017-0000 16-23-107-017-0000 16-23-107-017-0000 16-23-107-017-0000 16-23-107-017-0000 16-23-107-017-0000 16-23-107-017-0000 16-23-107-017-0000 16-23-107-017-0000 16-23-107-017-0000 16-23-107-017-0000 16-23-107-017-0000 16-23-107-017-0000 16-23-107-017-0000 16-23-107-017-0000 16-23-107-017-0000 16-23-107-017-0000 16-23-107-017-0000 16-23-107-017-0000 16-23-107-017-0000 16-23-107-017-0000 16-23-107-017-0000 16-23-107-017-0000 16-23-107-017-0000 16-23-107-017-0000 16-23-107-017-0000 16-23-107-017-0000 16-23-107-017-0000 16-23-107-017-0000 16-23-107-017-0000 16-23-107-017-0000 16-23-107-017-0000 16-23-107-017-0000 16-23-107-017-0000 16-23-107-017-0000 16-23-107-017-0000 16-23-107-017-0000 16-23-107-017-0000 16-23-107-017-0000 16-23-107-017-0000 16-23-107-017-0000 | 3544 W DOUGLAS BLVD 1338 S KARLOV AVE 13412 W FLOURNOY ST 1216 S LAWNDALE AVE 1611 S LAWNDALE AVE 1611 S LAWNDALE AVE 1637 W DOUGLAS BLVD 1234 S HARDING AVE 1511 S KEELER AVE 3921 W ROOSEVELT RD 3551 W LEXINGTON ST 720 S KARLOV AVE 733 S KARLOV AVE 1249 S KILBOURN AVE 1254 S KEELER AVE 1219 S KARLOV AVE 1254 S KEELER AVE 1219 S KARLOV AVE 1245 S KORLOV AVE 1254 S WELDENG ST 4709 W HARRISON ST 4709 W HARRISON ST 4709 W HARRISON ST 4708 W FLOURNOY ST 1604 S PULASKI RD 3843 W FLOURNOY ST 1225 S AVERS AVE 1245 S INDEPENDENCE BLVD 1211 S PULASKI RD 1355 S CHRISTIANA AVE 1256 S ALBANY AVE 1350 S KEDZIE AVE 1316 W 15TH PL 1300 S HARDING AVE 1541 S KILDARE AVE 1541 S KILDARE AVE 1541 S KILDARE AVE 1545 S KILDARE AVE 1546 S CHRISTIANA AVE 1141 S KEDVALE AVE 1158 S KOSTNER AVE 1151 S CENTRAL PARK AVE | Owned by City | RT-4 RT-4 RT-4 RT-4 RT-4 RT-4 RT-4 RT-3 RT-4 RT-4 RT-4 RT-4 RT-4 RT-4 RT-4 RT-4 | 24 NORTH LAWNDALE 24 NORTH LAWNDALE 24 RAST GARFIELD PARK 24 NORTH LAWNDALE 24 RAST GARFIELD PARK 24 WEST GARFIELD PARK 24 WEST GARFIELD PARK 24 WEST GARFIELD PARK 24 NORTH LAWNDALE 24 NORTH L | Verified Verified Verified Verified Verified Verified Verified Partially Verified Verified Unverified | 5/28/1998 - 11/14/1989 - 11/12/12001 - 3/31/1977 9/22/2000 - 11/9/1989 |
| 16-22-213-016-0000 16-13-104-020-0000 16-23-306-004-0000 16-23-306-004-0000 16-23-120-007-0000 16-23-100-030-0000 16-23-101-003-00000 16-23-101-003-00000 16-13-101-003-00000 16-13-101-003-00000 16-15-113-006-0000 16-15-113-006-0000 16-15-113-006-0000 16-15-101-00000 16-15-101-00000 16-15-101-00000 16-15-101-00000 16-15-300-016-00000 16-15-300-016-00000 16-13-300-016-00000 16-13-300-016-00000 16-23-102-00000 16-23-102-00000 16-23-103-00000 16-23-103-00000 16-23-103-00000 16-23-103-00000 16-23-103-00000 16-23-103-00000 16-23-103-00000 16-23-103-00000 16-23-103-00000 16-23-103-00000 16-23-103-00000 16-23-103-00000 16-23-103-00000 16-23-103-00000 16-23-103-00000 16-23-103-00000 16-23-103-00000 16-23-103-00000 16-23-103-00000 16-23-138-034-00000 16-23-138-034-00000 16-23-138-034-00000 16-23-131-003-00000 16-23-131-003-00000 16-23-131-003-00000 16-23-131-003-00000 16-23-131-003-00000 16-23-131-003-00000 16-23-131-003-00000 16-23-131-003-00000 16-23-131-003-00000 16-23-131-003-00000 16-23-131-003-00000 16-23-131-003-00000 16-23-131-003-00000 16-23-131-003-00000 16-23-131-003-00000 16-23-131-003-00000 16-23-131-003-00000 16-23-131-003-00000 16-23-131-003-00000 16-23-131-003-00000 16-23-131-003-00000 16-23-131-003-00000 16-23-131-003-00000 16-23-131-003-00000 16-23-131-003-00000 16-23-131-003-00000 16-23-131-003-00000 16-23-131-003-00000 16-23-131-003-00000 16-23-131-003-00000 16-23-131-003-00000 16-23-131-003-00000 16-23-131-003-00000 16-23-131-003-00000 | 3544 W DOUGLAS BLVD 1338 S KARLOV AVE 13412 W FLOURNOY ST 1216 S LAWNDALE AVE 1611 S LAWNDALE AVE 1611 S LAWNDALE AVE 1637 W DOUGLAS BLVD 1234 S HARDING AVE 1511 S KEELER AVE 3921 W ROOSEVELT RD 4257 W ROOSEVELT RD 4257 W ROOSEVELT RD 4257 W ROOSEVELT RD 4257 W ROOSEVELT RD 4251 W REVINCTON ST 720 S KARLOV AVE 1234 S KARLOV AVE 1249 S KARLOV AVE 1249 S KARLOV AVE 1219 S KARLOV AVE 1219 S KARLOV AVE 1219 S KARLOV AVE 1219 S KARLOV AVE 1217 S TROY ST 4709 W HARRISON ST 4708 W FLOURNOY ST 1604 S PULASKI RD 3947 W ROOSEVELT RD 3853 W FLOURNOY ST 1222 S AVERS AVE 1245 S INDEPENDENCE BLVD 1211 S PULASKI RD 1847 S HARDING AVE 1555 S CHRISTIANA AVE 1530 S KEDZIE AVE 1316 W 15TH PL 1300 S HARDING AVE 1531 S KILDARE AVE 1541 S KILDARE AVE 1545 S KILDARE AVE | Owned by City | RT-4 RT-4 RT-4 RT-4 RT-4 RT-4 RT-4 RT-5 RT-4 RT-5 RT-4 RT-5 RT-4 RT-5 RT-4 RT-6 RT-6 RT-6 RT-7 RT-7 RT-7 RT-7 RT-7 RT-7 RT-7 RT-7 | 24 NORTH LAWNDALE 24 NORTH LAW | Verified Verified Verified Verified Verified Verified Verified Partially Verified Unverified | 5/28/1998 - 11/14/1989 - 11/12/12001 - 3/31/1977 9/22/2000 - 11/9/1989 |
| 16-22-213-016-0000 16-13-104-020-0000 16-23-306-004-0000 16-23-306-004-0000 16-23-120-007-0000 16-23-120-007-0000 16-23-22-27-006-0000 16-23-202-045-0000 16-13-413-006-0000 16-15-413-006-0000 16-15-413-006-0000 16-15-413-006-0000 16-15-413-006-0000 16-15-413-006-0000 16-15-413-006-0000 16-15-413-006-0000 16-15-30-016-0000 16-15-30-016-0000 16-15-30-016-0000 16-15-30-016-0000 16-15-30-016-0000 16-15-30-016-0000 16-15-30-016-0000 16-23-107-00000 16-23-107-0000 16-23-107-017-0000 16-23-107-017-0000 16-23-107-017-0000 16-23-107-017-0000 16-23-107-017-0000 16-23-107-017-0000 16-23-107-017-0000 16-23-107-017-0000 16-23-107-017-0000 16-23-107-017-0000 16-23-107-017-0000 16-23-107-017-0000 16-23-13-01-01000 16-23-13-01-01000 16-23-13-01-01000 16-23-13-01-01000 16-23-128-034-0000 16-23-128-034-0000 16-23-128-034-0000 16-23-128-034-0000 16-23-128-034-0000 16-23-33-7-042-0000 16-23-33-7-042-0000 16-23-33-7-042-0000 16-23-33-7-042-0000 16-23-33-7-042-00000 16-23-33-0000 16-23-33-0000 16-23-30-0000 16-23-30-0000 | 3544 W DOUGLAS BLVD 1338 S KARLOV AVE 3412 W FLOURNOY ST 1216 S LAWNDALE AVE 1611 S LAWNDALE AVE 1611 S LAWNDALE AVE 1637 W DOUGLAS BLVD 1234 S HARDING AVE 1511 S KEELER AVE 3921 W ROOSEVELT RD 4257 W ROOSEVELT RD 4257 W ROOSEVELT RD 4257 W ROOSEVELT RD 4258 KARLOV AVE 1235 S KARLOV AVE 1240 S KIRBOURN AVE 1254 S KEELER AVE 1219 S KARLOV AVE 1254 S KEELER AVE 1219 S KARLOV AVE 1217 S TROY ST 4709 W HARRISON ST 4708 W FLOURNOY ST 1604 S PULASKI RD 3853 W FLOURNOY ST 1225 S AVE 1245 S INDEPENDENCE BLVD 1211 S PULASKI RD 1847 S HARDING AVE 1555 S CHRISTIANA AVE 1256 S ALBANY AVE 1530 S KEDZIE AVE 1316 W 15TH PL 1310 S HARDING AVE 1545 S KILDARE AVE 1546 S CHRISTIANA AVE 1941 S CENTRAL PARK AVE 1943 S KEDZIE AVE | Owned by City | RT-4 RT-4 RT-4 RT-4 RT-4 RT-4 RT-4 RT-4 | 24 NORTH LAWNDALE 24 NORTH LAWNDALE 24 RAST GARFIELD PARK 24 NORTH LAWNDALE | Verified Verified Verified Verified Verified Verified Verified Partially Verified Verified Unverified | 5/28/1998 - 11/14/1989 - 11/12/12001 - 3/31/1977 9/22/2000 - 11/9/1989 |
| 16-22-213-016-0000 16-13-104-020-0000 16-23-306-004-0000 16-23-306-004-0000 16-23-120-007-0000 16-23-120-007-0000 16-23-101-003-00000 16-23-101-003-00000 16-13-101-003-00000 16-13-413-006-0000 16-15-413-006-0000 16-15-413-006-0000 16-15-413-006-0000 16-15-413-006-0000 16-15-413-006-0000 16-22-109-003-00000 16-22-109-003-00000 16-23-100-000000 16-15-300-0016-00000 16-15-300-0016-00000 16-15-300-00000 16-15-300-00000 16-23-107-00000 16-23-107-00000 16-23-107-00000 16-23-107-00000 16-23-107-00000 16-23-107-00000 16-23-107-00000 16-23-107-00000 16-23-107-00000 16-23-107-00000 16-23-107-00000 16-23-107-00000 16-23-107-00000 16-23-107-00000 16-23-107-00000 16-23-107-00000 16-23-107-00000 16-23-107-00000 16-23-107-00000 16-23-107-00000 16-23-107-00000 16-23-107-00000 16-23-128-00000 16-23-128-00000 16-23-128-00000 16-23-128-000000 16-23-128-000000 16-23-128-00000000000000000000000000000000000 | 3544 W DOUGLAS BLVD 1338 S KARLOV AVE 1318 S KARLOV AVE 3412 W FLOURNOY ST 1216 S LAWNDALE AVE 1611 S LAWNDALE AVE 1611 S LAWNDALE AVE 1611 S LAWNDALE AVE 1611 S LAWNDALE AVE 1637 W DOUGLAS BLVD 1234 S HARDING AVE 1511 S KEELER AVE 1921 W ROOSEVELT RD 3551 W LEXINGTON ST 720 S KARLOV AVE 733 S KARLOV AVE 1249 S KARLOV AVE 1254 S KEELER AVE 1219 S KARLOV AVE 1275 TROY ST 4708 W FLOURNOY ST 1604 S PULASKI RD 1847 S HARDING AVE 1255 S KEELER AVE 1215 S TROY ST 4708 W FLOURNOY ST 1604 S PULASKI RD 1847 S HARDING AVE 1255 S CHRISTIANA AVE 1256 S ALBANY AVE 1255 S CHRISTIANA AVE 1256 S ALBANY AVE 1330 S KEDZIE AVE 1316 W 15TH PL 1300 S HARDING AVE 1541 S KILDARE AVE 1541 S KILDARE AVE 1541 S KILDARE AVE 1545 S KILDARE AVE 1546 S CHRISTIANA AVE 1957 S CHRISTIANA AVE 1957 S CHRISTIANA AVE 1957 S CHRISTIANA AVE 1957 S CHRISTIANA AVE 1933 S KEDZIE AVE 3021 W CULLERTON ST | Owned by City | RT-4 RT-4 RT-4 RT-4 RT-4 RT-4 RT-4 RT-3 RT-4 RT-4 RT-4 RT-4 RT-4 RT-5 M1-2 RT-4 RT-4 RT-4 RT-5 RT-4 RT-6 RT-7 RT-4 RT-7 RT-7 RT-7 RT-7 RT-7 RT-7 RT-7 RT-7 | 24 NORTH LAWNDALE 24 NORTH LAWNDALE 24 RAST GARFIELD PARK 24 NORTH LAWNDALE 24 RAST GARFIELD PARK 24 WEST GARFIELD PARK 24 WEST GARFIELD PARK 24 WEST GARFIELD PARK 24 NORTH LAWNDALE 25 NORTH LAWNDALE 26 NORTH LAWNDALE 26 NORTH LAWNDALE 27 NORTH LAWNDALE 27 NORTH LAWNDALE 28 NORTH LAWNDALE 29 NORTH LAWNDALE 24 NORTH LAWNDALE 25 NORTH LAWNDALE 26 NORTH LAWNDALE 27 NORTH L | Verified Verified Verified Verified Verified Verified Verified Partially Verified Verified Unverified | 5/28/1998 - 11/14/1989 - 11/12/12001 - 3/31/1977 9/22/2000 - 11/9/1989 |
| 16-22-213-016-0000 16-13-104-020-0000 16-23-306-004-0000 16-23-306-004-0000 16-23-120-007-0000 16-23-120-007-0000 16-23-22-27-006-0000 16-23-202-045-0000 16-13-413-006-0000 16-15-413-006-0000 16-15-413-006-0000 16-15-413-006-0000 16-15-413-006-0000 16-15-413-006-0000 16-15-413-006-0000 16-15-413-006-0000 16-15-30-016-0000 16-15-30-016-0000 16-15-30-016-0000 16-15-30-016-0000 16-15-30-016-0000 16-15-30-016-0000 16-15-30-016-0000 16-23-107-00000 16-23-107-0000 16-23-107-017-0000 16-23-107-017-0000 16-23-107-017-0000 16-23-107-017-0000 16-23-107-017-0000 16-23-107-017-0000 16-23-107-017-0000 16-23-107-017-0000 16-23-107-017-0000 16-23-107-017-0000 16-23-107-017-0000 16-23-107-017-0000 16-23-13-01-01000 16-23-13-01-01000 16-23-13-01-01000 16-23-13-01-01000 16-23-128-034-0000 16-23-128-034-0000 16-23-128-034-0000 16-23-128-034-0000 16-23-128-034-0000 16-23-33-7-042-0000 16-23-33-7-042-0000 16-23-33-7-042-0000 16-23-33-7-042-0000 16-23-33-7-042-00000 16-23-33-0000 16-23-33-0000 16-23-30-0000 16-23-30-0000 | 3544 W DOUGLAS BLVD 1338 S KARLOV AVE 3412 W FLOURNOY ST 1216 S LAWNDALE AVE 1611 S LAWNDALE AVE 1611 S LAWNDALE AVE 1637 W DOUGLAS BLVD 1234 S HARDING AVE 1511 S KEELER AVE 3921 W ROOSEVELT RD 4257 W ROOSEVELT RD 4257 W ROOSEVELT RD 4257 W ROOSEVELT RD 4258 KARLOV AVE 1235 S KARLOV AVE 1240 S KIRBOURN AVE 1254 S KEELER AVE 1219 S KARLOV AVE 1254 S KEELER AVE 1219 S KARLOV AVE 1217 S TROY ST 4709 W HARRISON ST 4708 W FLOURNOY ST 1604 S PULASKI RD 3853 W FLOURNOY ST 1225 S AVE 1245 S INDEPENDENCE BLVD 1211 S PULASKI RD 1847 S HARDING AVE 1555 S CHRISTIANA AVE 1256 S ALBANY AVE 1530 S KEDZIE AVE 1316 W 15TH PL 1310 S HARDING AVE 1545 S KILDARE AVE 1546 S CHRISTIANA AVE 1941 S CENTRAL PARK AVE 1943 S KEDZIE AVE | Owned by City | RT-4 RT-4 RT-4 RT-4 RT-4 RT-4 RT-4 RT-4 | 24 NORTH LAWNDALE 24 NORTH LAWNDALE 24 RAST GARFIELD PARK 24 NORTH LAWNDALE | Verified Verified Verified Verified Verified Verified Verified Partially Verified Verified Unverified | 5/28/1998 - 11/14/1989 - 11/12/12001 - 3/31/1977 9/22/2000 - 11/9/1989 |

8/8/2017

| 16-24-305-019-0000 | 1919 S ALBANY AVE | Owned by City - | RT-4 | 24 SOUTH LAWNDALE | Verified | 2/20/1998 - |
|------------------------------------------------------------------------------------------------------------|------------------------------------------------------------------------------------------------------------|---------------------------------------------------------------------------------|------------------------------|-------------------------------------------------------------------------|----------------------------------------------------------------------------------------------|--------------|
| 16-23-422-025-0000 | 1908 S KEDZIE AVE | Owned by City - | B3-2 | 24 NORTH LAWNDALE | Unverified - | - |
| 16-23-410-014-0000 | 3400 W OGDEN AVE | Owned by City - | C1-2 | 24 NORTH LAWNDALE | Unverified - | - |
| 16-23-406-023-0000 | 1620 S SAWYER AVE | Owned by City - | RT-4 | 24 NORTH LAWNDALE | Unverified - | = |
| 16-23-226-019-0000 16-23-303-003-0000 | 1551 S HOMAN AVE 1607 S AVERS AVE | Owned by City - | RT-4 RT-4 | 24 NORTH LAWNDALE 24 NORTH LAWNDALE | Unverified - Unverified - | - |
| 16-23-104-019-0000 | 1214 S LAWNDALE AVE | Owned by City - Owned by City - | B3-2 | 24 NORTH LAWNDALE | Unverified - | |
| 16-23-105-016-0000 | 1241 S LAWNDALE AVE | Owned by City - | RT-4 | 24 NORTH LAWNDALE | Unverified - | = |
| 16-23-306-001-0000 | 1601 S LAWNDALE AVE | Owned by City - | B3-2 | 24 NORTH LAWNDALE | Unverified - | - |
| 16-24-101-041-0000 | 1254 S ALBANY AVE | Owned by City - | RM-5 | 24 NORTH LAWNDALE | Unverified - | - |
| 16-14-307-029-0000 | 719 S INDEPENDENCE BLVD | Owned by City - | RM-5 | 24 EAST GARFIELD PARK | Verified | 12/24/1975 - |
| 16-23-214-023-0000 | 1432 S DRAKE AVE | Owned by City - | RT-4 | 24 NORTH LAWNDALE | Unverified - | = |
| 16-24-103-002-0000 | 1303 S TROY ST | Owned by City - | RM-5 | 24 NORTH LAWNDALE | Unverified - | - |
| 16-23-403-029-0000 | 1624 S HOMAN AVE 3955 W POLK ST | Owned by City - | RT-4 | 24 NORTH LAWNDALE | Unverified - Verified | 1/29/1999 - |
| 16-14-313-003-0000 16-15-411-001-0000 | 4127 W FIFTH AVE | Owned by City - Owned by City - | C1-2 RT-4 | 24 WEST GARFIELD PARK 24 WEST GARFIELD PARK | Verified | 11/15/2012 - |
| 16-23-219-033-0000 | 1448 S SPAULDING AVE | Owned by City - | RT-4 | 24 NORTH LAWNDALE | Partially Verified - | - |
| 16-24-104-011-0000 | 3148 W 15TH ST | Owned by City - | B3-2 | 24 NORTH LAWNDALE | Partially Verified - | - |
| 16-23-218-004-0000 | 3351 W DOUGLAS BLVD | Owned by City - | RT-4 | 24 NORTH LAWNDALE | Partially Verified - | - |
| 16-24-103-021-0000 | 1312 S ALBANY AVE | Owned by City - | RM-5 | 24 NORTH LAWNDALE | Partially Verified - | - |
| 16-23-205-025-0000 | 1251 S CHRISTIANA AVE | Owned by City - | RT-4 | 24 NORTH LAWNDALE | Partially Verified - | - |
| 16-24-101-020-0000 | 1239 S TROY ST | Owned by City - | RM-5 | 24 NORTH LAWNDALE | Verified | 3/6/1986 - |
| 16-24-101-015-0000 | 1227 S TROY ST | Owned by City - | RM-5 | 24 NORTH LAWNDALE | Verified | 11/13/1974 - |
| 16-23-415-065-0000 | 1928 S DRAKE AVE | Owned by City - | RT-4 RT-4 | 24 NORTH LAWNDALE | Partially Verified - Partially Verified - | - |
| 16-23-420-039-0000 16-14-307-004-0000 | 1948 S SPAULDING AVE 719 S INDEPENDENCE BLVD | Owned by City - Owned by City - | RM-5 | 24 NORTH LAWNDALE 24 EAST GARFIELD PARK | Partially Verified - Verified | 12/24/1975 - |
| 16-24-301-057-0000 | 1875 S KEDZIE AVE | Owned by City - | B3-2 | 24 NORTH LAWNDALE | Partially Verified - | - |
| 16-23-414-012-0000 | 1825 S SAWYER AVE | Owned by City - | RT-4 | 24 NORTH LAWNDALE | Partially Verified - | - |
| 16-23-406-016-0000 | 1639 S SPAULDING AVE | Owned by City - | RT-4 | 24 NORTH LAWNDALE | Partially Verified - | - |
| 16-23-217-024-0000 | 1442 S HOMAN AVE | Owned by City - | RT-4 | 24 NORTH LAWNDALE | Verified | 1/14/2002 - |
| 16-13-325-032-0000 | 1136 S ALBANY AVE | Owned by City - | RT-4 | 24 NORTH LAWNDALE | Unverified - | - |
| 16-15-400-030-0000 | 4302 W FLOURNOY ST | Owned by City - | RS-3 | 24 WEST GARFIELD PARK | Unverified - | - |
| 16-15-402-001-0000 | 4359 W LEXINGTON ST | Owned by City - | RS-3 | 24 WEST GARFIELD PARK | Unverified - | - |
| 16-15-407-007-0000 | 4041 W HARRISON ST 3354 W POLK ST | Owned by City - | RT-4 | 24 WEST GARFIELD PARK | Unverified - Verified | 8/20/2009 - |
| 16-14-410-037-0000 16-13-308-007-0000 | 751 S KEDZIE AVE | Owned by City - Owned by City - | PD 535 RT-4 | 24 EAST GARFIELD PARK 24 EAST GARFIELD PARK | Unverified - | 8/20/2009 - |
| 16-15-412-048-0000 | 716 S PULASKI RD | Owned by City - | B3-2 | 24 WEST GARFIELD PARK | Unverified - | - - |
| 16-22-109-006-0000 | 1415 S KILBOURN AVE | Owned by City - | RT-4 | 24 NORTH LAWNDALE | Unverified - | - |
| 16-15-415-003-0000 | 4325 W FIFTH AVE | Owned by City - | PD 1351 | 24 NORTH LAWNDALE | Unverified - | - |
| 16-14-327-031-0000 | 1138 S INDEPENDENCE BLVD | Owned by City - | RT-4 | 24 NORTH LAWNDALE | Unverified - | - |
| 16-14-328-052-0000 | 3634 W ROOSEVELT RD | Owned by City - | C1-2 | 24 NORTH LAWNDALE | Unverified - | - |
| 16-14-328-053-0000 | 3632 W ROOSEVELT RD | Owned by City - | C1-2 | 24 NORTH LAWNDALE | Unverified - | - |
| 16-24-102-008-0000 16-22-110-014-0000 | 1319 S KEDZIE AVE 1441 S KENNETH AVE | Owned by City - Owned by City - | B3-3 RT-4 | 24 NORTH LAWNDALE 24 NORTH LAWNDALE | Unverified - Unverified - | - |
| 16-22-110-039-0000 | 1442 S KOSTNER AVE | Owned by City - | RT-4 | 24 NORTH LAWNDALE | Unverified - | - |
| 16-22-115-031-0000 | 1536 S KILBOURN AVE | Owned by City - | RT-4 | 24 NORTH LAWNDALE | Unverified - | - |
| 16-22-412-037-0000 | 1840 S KOMENSKY AVE | Owned by City - | RT-4 | 24 NORTH LAWNDALE | Unverified - | - |
| 16-22-413-034-0000 | 1830 S PULASKI RD | Owned by City - | C1-2 | 24 NORTH LAWNDALE | Unverified - | - |
| 16-15-312-009-0000 | 4741 W ARTHINGTON ST | Owned by City - | M1-2 | 24 AUSTIN | Unverified - | 11/18/1992 - |
| 16-22-209-035-0000 16-14-323-012-0000 | 4308 W 14TH ST 3945 W FILLMORE ST | Owned by City - Owned by City - | RT-4 RT-4 | 24 NORTH LAWNDALE 24 NORTH LAWNDALE | Verified Unverified - | 11/18/1992 - |
| 16-14-406-023-0000 | 3303 W FLOURNOY ST | Owned by City - | RT-4 | 24 EAST GARFIELD PARK | Unverified - | - |
| 16-22-213-027-0000 | 1331 S KEDVALE AVE | Owned by City - | RT-4 | 24 NORTH LAWNDALE | Verified | 1/3/2002 - |
| 16-24-311-018-0000 | 2130 S ALBANY AVE | Owned by City - | M1-2 | 24 SOUTH LAWNDALE | Unverified - | = |
| 16-24-105-029-0000 | 1502 S ALBANY AVE | Owned by City - | RM-5 | 24 NORTH LAWNDALE | Unverified - | - |
| 16-22-219-011-0000 | 1429 S KEELER AVE | Owned by City - | RT-4 | 24 NORTH LAWNDALE | Verified | 7/17/2003 - |
| 16-14-427-038-0000 16-14-500-029-0000 | 3406 W ROOSEVELT RD 3407 W HARRISON ST | Owned by City - | B3-2 M1-3 | 24 NORTH LAWNDALE 24 EAST GARFIELD PARK | Unverified - Unverified - | = |
| 16-23-210-012-0000 | 1300 S CHRISTIANA AVE | Owned by City - Owned by City Y | RT-4 | 24 NORTH LAWNDALE | Partially Verified - | - - |
| 16-22-220-005-0000 | 1411 S KEDVALE AVE | Owned by City - | RT-4 | 24 NORTH LAWNDALE | Unverified - | - |
| 16-22-220-006-0000 | 1413 S KEDVALE AVE | Owned by City - | RT-4 | 24 NORTH LAWNDALE | Unverified - | - |
| 16-14-426-015-0000 | 3515 W GRENSHAW ST | Owned by City - | PD 793 | 24 NORTH LAWNDALE | Unverified - | - |
| 16-23-229-020-0000 | 1553 S SAWYER AVE | Owned by City - | RT-4 | 24 NORTH LAWNDALE | Unverified - | - |
| 16-23-326-021-0000 | 2134 S MILLARD AVE | Owned by City - | RT-4 | 24 NORTH LAWNDALE | Unverified - | - |
| 16-24-311-012-0000 | 2116 S ALBANY AVE | Owned by City - | M1-2 RT-4 | 24 SOUTH LAWNDALE | Unverified - | - |
| 16-23-320-019-0000 16-23-420-041-0000 | 1957 S AVERS AVE 1952 S SPAULDING AVE | Owned by City - Owned by City - | RT-4 | 24 NORTH LAWNDALE 24 NORTH LAWNDALE | Unverified - Unverified - | - |
| 16-23-327-041-0000 | 1910 S CENTRAL PARK AVE | Owned by City - | C1-2 | 24 NORTH LAWNDALE | Unverified - | - - |
| 16-23-417-016-0000 | 1949 S ST LOUIS AVE | Owned by City - | RT-4 | 24 NORTH LAWNDALE | Unverified - | - |
| 16-23-422-036-0000 | 1950 S KEDZIE AVE | Owned by City - | B3-2 | 24 NORTH LAWNDALE | Unverified - | - |
| 16-23-412-021-0000 | 1840 S SPAULDING AVE | Owned by City - | RT-4 | 24 NORTH LAWNDALE | Unverified - | - |
| 16-23-410-013-0000 | 3408 W OGDEN AVE | Owned by City - | C1-2 | 24 NORTH LAWNDALE | Verified | 7/20/1999 - |
| 16-23-309-002-0000 | 1807 S HARDING AVE | Owned by City - | RT-4 | 24 NORTH LAWNDALE | Unverified - | - |
| 16-23-404-053-0000 16-23-404-055-0000 | 3352 W OGDEN AVE 3348 W OGDEN AVE | Owned by City - Owned by City - | C1-2 C1-2 | 24 NORTH LAWNDALE 24 NORTH LAWNDALE | Unverified - Unverified - | - |
| 16-23-226-020-0000 | 1555 S HOMAN AVE | Owned by City - | B3-2 | 24 NORTH LAWNDALE 24 NORTH LAWNDALE | Unverified - | - |
| 16-15-425-005-0000 | 1155 S KOSTNER AVE | Owned by City - | PD 1352 | 24 NORTH LAWNDALE | Unverified - | - |
| 16-15-415-019-0000 | 4346 W GRENSHAW ST | Owned by City - | PD 1352 | 24 NORTH LAWNDALE | Unverified - | - |
| 16-15-416-025-0000 | 4220 W TAYLOR ST | Owned by City - | M1-2 | 24 WEST GARFIELD PARK | Unverified - | = |
| 16-24-104-010-0000 | 1433 S KEDZIE AVE | Owned by City - | B3-2 | 24 NORTH LAWNDALE | Unverified - | - |
| 16-23-220-004-0000 | 3245 W DOUGLAS BLVD | Owned by City - | RT-4 | 24 NORTH LAWNDALE | Unverified - | - |
| 16-23-220-009-0000 | 1419 S SPAULDING AVE | Owned by City - Owned by City - | RT-4 B3-2 | 24 NORTH LAWNDALE 24 NORTH LAWNDALE | Unverified - Unverified - | - |
| 16-23-221-026-0000 16-23-215-019-0000 | 1430 S KEDZIE AVE 1449 S DRAKE AVE | Owned by City - | RT-4 | 24 NORTH LAWNDALE | Unverified - | - |
| 16-14-426-006-0000 | 3559 W GRENSHAW ST | Owned by City - | RT-4 | 24 NORTH LAWNDALE | Verified | 1/27/1976 - |
| 16-22-215-025-0000 | 1314 S PULASKI RD | Owned by City - | C1-2 | 24 NORTH LAWNDALE | Verified | 3/14/2006 - |
| 16-23-228-034-0000 | 1532 S SAWYER AVE | Owned by City - | RT-4 | 24 NORTH LAWNDALE | Partially Verified - | - |
| 16-23-229-001-0000 | 1503 S SAWYER AVE | Owned by City - | RT-4 | 24 NORTH LAWNDALE | Partially Verified - | - |
| 16-24-104-019-0000 16-23-218-003-0000 | 3122 W 15TH ST 3353 W DOUGLAS BLVD | Owned by City - Owned by City - | RM-5 RT-4 | 24 NORTH LAWNDALE 24 NORTH LAWNDALE | Partially Verified - Partially Verified - | - |
| 16-24-100-026-0000 | 1255 S KEDZIE AVE | Owned by City - | B3-3 | 24 NORTH LAWNDALE | Partially Verified - | - |
| 16-23-416-078-0000 | 3508 W CERMAK RD | Owned by City - | C1-2 | 24 NORTH LAWNDALE | Verified | 3/1/1978 - |
| 16-24-304-001-0000 | 1903 S TROY ST | Owned by City - | RT-4 | 24 NORTH LAWNDALE | Verified | 11/22/1977 - |
| 16-23-105-034-0000 | 1246 S MILLARD AVE | Owned by City - | RT-4 | 24 NORTH LAWNDALE | Unverified - | - |
| 16-24-309-002-0000 | | Owned by City - | RT-4 | 24 SOUTH LAWNDALE | Partially Verified - | - |
| | 2003 S ALBANY AVE | | DT 1 | | | |
| 16-23-318-026-0000 | 1900 S SPRINGFIELD AVE | Owned by City - | RT-4 | 24 NORTH LAWNDALE | Partially Verified - | = |
| 16-23-318-026-0000 16-23-416-086-0000 | 1900 S SPRINGFIELD AVE 3500 W CERMAK RD | Owned by City - Owned by City - | RT-4 C1-2 RT-4 | 24 NORTH LAWNDALE | Partially Verified - | - - - |
| 16-23-318-026-0000 | 1900 S SPRINGFIELD AVE | Owned by City - Owned by City - | C1-2 | | Partially Verified - | - - - |
| 16-23-318-026-0000 16-23-416-086-0000 16-23-400-080-0000 16-23-409-026-0000 16-23-406-006-0000 | 1900 S SPRINGFIELD AVE 3500 W CERMAK RD 1832 S DRAKE AVE 3442 W OGDEN AVE 1615 S SPAULDING AVE | Owned by City - | C1-2 RT-4 C1-2 RT-4 | 24 NORTH LAWNDALE 24 NORTH LAWNDALE 24 NORTH LAWNDALE 24 NORTH LAWNDALE | Partially Verified - Partially Verified - Partially Verified - Partially Verified - | |
| 16-23-318-026-0000 16-23-416-086-0000 16-23-400-080-0000 16-23-409-026-0000 | 1900 S SPRINGFIELD AVE 3500 W CERMAK RD 1832 S DRAKE AVE 3442 W OGDEN AVE | Owned by City - Owned by City - Owned by City - Owned by City - | C1-2 RT-4 C1-2 | 24 NORTH LAWNDALE 24 NORTH LAWNDALE 24 NORTH LAWNDALE | Partially Verified - Partially Verified - Partially Verified - | 11/18/1991 - |

| 16-13-312-020-0000 | 3117 W POLK ST | Owned by City - | RT-4 | 24 EAST GARFIELD PARK | Unverified | - |
|------------------------------------------|------------------------------------------------------|------------------------------------|--------------------|-----------------------------------------|------------------------------------------|----------------------------|
| 16-13-325-017-0000 | 1143 S TROY ST | Owned by City - | B3-3 | 24 NORTH LAWNDALE | Unverified | - |
| 16-22-211-032-0000 16-22-212-033-0000 | 1326 S KEELER AVE 1322 S KEDVALE AVE | Owned by City - Owned by City - | RT-4 RT-4 | 24 NORTH LAWNDALE 24 NORTH LAWNDALE | Unverified Unverified | |
| 16-14-326-037-0000 | 3912 W ROOSEVELT RD | Owned by City - | C1-2 | 24 NORTH LAWNDALE | Unverified | |
| 16-23-303-001-0000 | 1601 S AVERS AVE | Owned by City - | B3-2 | 24 NORTH LAWNDALE | Verified | 12/31/1984 - |
| 16-13-308-020-0000 | 3121 W LEXINGTON ST | Owned by City - | RT-4 | 24 EAST GARFIELD PARK | Unverified | - |
| 16-22-109-002-0000 | 1405 S KILBOURN AVE | Owned by City - | RT-4 | 24 NORTH LAWNDALE 24 NORTH LAWNDALE | Unverified Unverified | - |
| 16-22-109-019-0000 16-15-415-013-0000 | 1451 S KILBOURN AVE 1121 S KOSTNER AVE | Owned by City - Owned by City - | RT-4 PD 1352 | 24 NORTH LAWNDALE 24 NORTH LAWNDALE | Unverified | |
| 16-14-310-039-0000 | 746 S INDEPENDENCE BLVD | Owned by City - | RM-5 | 24 WEST GARFIELD PARK | Unverified | - |
| 16-22-110-009-0000 | 1423 S KENNETH AVE | Owned by City - | RT-4 | 24 NORTH LAWNDALE | Unverified | |
| 16-22-110-013-0000 | 1439 S KENNETH AVE | Owned by City - | RT-4 | 24 NORTH LAWNDALE | Unverified | - |
| 16-15-300-007-0000 16-22-413-035-0000 | 4737 W HARRISON ST 1834 S PULASKI RD | Owned by City - Owned by City - | M1-2 C1-2 | 24 AUSTIN 24 NORTH LAWNDALE | Unverified Unverified | |
| 16-15-310-038-0000 | 4714 W ARTHINGTON ST | Owned by City - | M1-2 | 24 AUSTIN | Unverified | - |
| 16-22-206-026-0000 | 1234 S KOMENSKY AVE | Owned by City - | RT-4 | 24 NORTH LAWNDALE | Unverified | - |
| 16-14-305-023-0000 | 717 S PULASKI RD | Owned by City - | B3-2 | 24 WEST GARFIELD PARK | Unverified | - |
| 16-22-200-025-0000 | 1255 S KOSTNER AVE | Owned by City - | RT-4 | 24 NORTH LAWNDALE | Unverified | - |
| 16-15-325-004-0000 16-14-401-039-0000 | 4458 W FILLMORE ST 3451 W HARRISON ST | Owned by City - Owned by City - | M2-3 M1-3 | 24 NORTH LAWNDALE 24 EAST GARFIELD PARK | Unverified Verified | 2/12/2019 - |
| 16-24-303-001-0000 | 1901 S KEDZIE AVE | Owned by City - | B3-2 | 24 NORTH LAWNDALE | Unverified | |
| 16-24-106-003-0000 | 1549 S KEDZIE AVE | Owned by City - | B3-2 | 24 NORTH LAWNDALE | Unverified | |
| 16-23-227-005-0000 | 1515 S CHRISTIANA AVE | Owned by City - | RT-4 | 24 NORTH LAWNDALE | Unverified | |
| 16-23-219-032-0000 16-24-105-017-0000 | 1446 S SPAULDING AVE 3121 W 15TH ST | Owned by City - | RT-4 RM-5 | 24 NORTH LAWNDALE 24 NORTH LAWNDALE | Unverified Verified | 12/29/1999 - |
| 16-14-403-039-0000 | 3200 W FLOURNOY ST | Owned by City - Owned by City - | B3-2 | 24 EAST GARFIELD PARK | Verified | 6/30/1971 - |
| 16-22-225-023-0000 | 1516 S TRIPP AVE | Owned by City - | RT-4 | 24 NORTH LAWNDALE | Unverified | |
| 16-22-227-032-0000 | 1538 S KEDVALE AVE | Owned by City - | RT-4 | 24 NORTH LAWNDALE | Unverified | |
| 16-14-426-024-0000 | 3544 W ROOSEVELT RD | Owned by City - | M1-1 | 24 NORTH LAWNDALE | Unverified | - |
| 16-15-427-028-0000 16-23-317-010-0000 | 4142 W ROOSEVELT RD 2123 S PULASKI RD | Owned by City - | C1-2 B3-2 | 24 NORTH LAWNDALE 24 NORTH LAWNDALE | Unverified Verified | 3/12/2012 - |
| 16-23-424-011-0000 | 2127 S TRUMBULL AVE | Owned by City - Owned by City - | RT-4 | 24 SOUTH LAWNDALE | Unverified | 3/12/2012 - |
| 16-23-418-047-0000 | 1934 S HOMAN AVE | Owned by City - | RT-4 | 24 NORTH LAWNDALE | Unverified | _ |
| 16-24-309-001-0000 | 2001 S ALBANY AVE | Owned by City - | RT-4 | 24 SOUTH LAWNDALE | Verified | 1/14/2002 - |
| 16-24-305-018-0000 | 1915 S ALBANY AVE | Owned by City - | RT-4 | 24 SOUTH LAWNDALE | Verified | 6/10/1997 - |
| 16-23-310-043-0000 | 3846 W 19TH ST 1858 S KEDZIE AVE | Owned by City - | RT-4 B3-2 | 24 NORTH LAWNDALE | Unverified | - |
| 16-23-414-042-0000 16-23-410-009-0000 | 3418 W OGDEN AVE | Owned by City - Owned by City - | C1-2 | 24 NORTH LAWNDALE 24 NORTH LAWNDALE | Unverified Unverified | |
| 16-23-410-002-0000 | 1819 S TRUMBULL AVE | Owned by City - | RT-4 | 24 NORTH LAWNDALE | Unverified | - |
| 16-23-404-056-0000 | 3344 W OGDEN AVE | Owned by City - | C1-2 | 24 NORTH LAWNDALE | Unverified | |
| 16-23-409-011-0000 | 1804 S TRUMBULL AVE | Owned by City - | RT-4 | 24 NORTH LAWNDALE | Verified | 11/21/1985 - |
| 16-23-404-049-0000 | 1660 S CHRISTIANA AVE | Owned by City - | RT-4 | 24 NORTH LAWNDALE | Unverified | - |
| 16-23-404-008-0000 16-23-404-030-0000 | 1621 S HOMAN AVE 1608 S CHRISTIANA AVE | Owned by City - Owned by City - | RT-4 RT-4 | 24 NORTH LAWNDALE 24 NORTH LAWNDALE | Unverified Unverified | |
| 16-14-422-008-0000 | 3533 W FILLMORE ST | Owned by City - | M1-2 | 24 NORTH LAWNDALE | Unverified | - |
| 16-15-424-019-0000 | 4054 W GRENSHAW ST | Owned by City - | RT-4 | 24 NORTH LAWNDALE | Unverified | |
| 16-15-425-004-0000 | 1153 S KOSTNER AVE | Owned by City - | PD 1352 | 24 NORTH LAWNDALE | Unverified | - |
| 16-15-425-012-0000 16-15-415-021-0000 | 4332 W ROOSEVELT RD 4346 W GRENSHAW ST | Owned by City - Owned by City - | PD 1352 PD 1352 | 24 NORTH LAWNDALE 24 NORTH LAWNDALE | Unverified Unverified | |
| 16-15-417-027-0000 | 4142 W TAYLOR ST | Owned by City - | M1-1 | 24 WEST GARFIELD PARK | Unverified | |
| 16-24-103-025-0000 | 1322 S ALBANY AVE | Owned by City - | RM-5 | 24 NORTH LAWNDALE | Unverified | - |
| 16-23-300-018-0000 | 1645 S PULASKI RD | Owned by City - | C1-2 | 24 NORTH LAWNDALE | Unverified | |
| 16-23-223-021-0000 | 1557 S DRAKE AVE | Owned by City - | B3-2 | 24 NORTH LAWNDALE | Unverified | - |
| 16-24-301-006-0000 16-23-305-021-0000 | 3157 W OGDEN AVE 1659 S RIDGEWAY AVE | Owned by City - Owned by City - | B3-2 RT-4 | 24 NORTH LAWNDALE 24 NORTH LAWNDALE | Unverified Unverified | |
| 16-24-101-022-0000 | 1245 S TROY ST | Owned by City - | RM-5 | 24 NORTH LAWNDALE | Verified | 3/15/1990 - |
| 16-23-213-003-0000 | 1311 S SAWYER AVE | Owned by City - | RT-4 | 24 NORTH LAWNDALE | Unverified | |
| 16-23-117-020-0000 | 1459 S AVERS AVE | Owned by City - | RT-4 | 24 NORTH LAWNDALE | Unverified | |
| 16-23-214-022-0000 | 1428 S DRAKE AVE | Owned by City - | RT-4 | 24 NORTH LAWNDALE | Unverified | - |
| 16-23-215-009-0000 16-22-215-001-0000 | 1431 S DRAKE AVE 1301 S KOMENSKY AVE | Owned by City - Owned by City - | RT-4 RT-4 | 24 NORTH LAWNDALE 24 NORTH LAWNDALE | Unverified Verified | 12/15/1978 - |
| 16-23-123-023-0000 | 1516 S SPRINGFIELD AVE | Owned by City - | RT-4 | 24 NORTH LAWNDALE | Verified | 7/6/1976 - |
| 16-23-227-008-0000 | 1521 S CHRISTIANA AVE | Owned by City - | RT-4 | 24 NORTH LAWNDALE | Partially Verified | |
| 16-23-220-028-0000 | 1440 S SAWYER AVE | Owned by City - | RT-4 | 24 NORTH LAWNDALE | Partially Verified | - |
| 16-23-211-029-0000 16-24-101-024-0000 | 3312 W DOUGLAS BLVD 1249 S TROY ST | Owned by City - Owned by City - | RT-4 RM-5 | 24 NORTH LAWNDALE 24 NORTH LAWNDALE | Partially Verified Verified | 4/19/1986 - |
| 16-24-101-019-0000 | 1237 S TROY ST | Owned by City - | RM-5 | 24 NORTH LAWNDALE | Verified | 1/28/1980 - |
| 16-23-104-004-0000 | 1213 S INDEPENDENCE BLVD | Owned by City - | RT-4 | 24 NORTH LAWNDALE | Verified | 6/13/1995 - |
| 16-15-415-001-0000 | 4353 W FIFTH AVE | Owned by City - | PD 1351 | 24 NORTH LAWNDALE | Verified | 8/18/1998 - |
| 16-13-325-043-0000 | 3108 W ROOSEVELT RD | Owned by City - | B3-3 | 24 NORTH LAWNDALE | Partially Verified | 2/28/1969 - |
| 16-23-421-036-0000 16-23-417-038-0000 | 1938 S SAWYER AVE 1920 S TRUMBULL AVE | Owned by City - Owned by City - | RT-4 RT-4 | 24 NORTH LAWNDALE 24 NORTH LAWNDALE | Partially Verified Partially Verified | |
| 16-23-416-049-0000 | 1956 S ST LOUIS AVE | Owned by City - | RT-4 | 24 NORTH LAWNDALE | Partially Verified | |
| 16-23-418-053-0000 | 1952 S HOMAN AVE | Owned by City - | RT-4 | 24 NORTH LAWNDALE | Partially Verified | - |
| 16-23-400-037-0000 | 1837 S CENTRAL PARK AVE | Owned by City - | RT-4 | 24 NORTH LAWNDALE | Partially Verified | - |
| 16-23-400-082-0000 16-23-309-010-0000 | 1836 S DRAKE AVE 1825 S HARDING AVE | Owned by City - Owned by City - | RT-4 RT-4 | 24 NORTH LAWNDALE 24 NORTH LAWNDALE | Partially Verified Partially Verified | |
| 16-23-312-033-0000 | 1816 S RIDGEWAY AVE | Owned by City - | RT-4 | 24 NORTH LAWNDALE | Partially Verified | - |
| 16-23-414-014-0000 | 1829 S SAWYER AVE | Owned by City - | RT-4 | 24 NORTH LAWNDALE | Partially Verified | |
| 16-23-406-015-0000 | 1637 S SPAULDING AVE | Owned by City - | RT-4 | 24 NORTH LAWNDALE | Partially Verified | |
| 16-22-219-006-0000 | 1413 S KEELER AVE | Owned by City - | RT-4 | 24 NORTH LAWNDALE 24 NORTH LAWNDALE | Partially Verified | 4/2/1970 - |
| 16-23-403-025-0000 16-14-422-023-0000 | 1608 S HOMAN AVE 3512 W GRENSHAW ST | Owned by City - Owned by City - | RT-4 RT-4 | 24 NORTH LAWNDALE 24 NORTH LAWNDALE | Partially Verified Verified | 4/19/1972 - 3/22/1991 - |
| 16-13-325-026-0000 | 1120 S ALBANY AVE | Owned by City - | RT-4 | 24 NORTH LAWNDALE | Unverified | ,, |
| 16-23-101-007-0000 | 3907 W ROOSEVELT RD | Owned by City - | B3-2 | 24 NORTH LAWNDALE | Unverified | - |
| 16-14-308-022-0000 | 3652 W LEXINGTON ST | Owned by City - | RT-4 | 24 EAST GARFIELD PARK | Unverified | - |
| 16-14-326-003-0000 16-22-107-025-0000 | 3951 W GRENSHAW ST 1319 S KILBOURN AVE | Owned by City - Owned by City - | C1-2 M2-3 | 24 NORTH LAWNDALE 24 NORTH LAWNDALE | Unverified Verified | 6/3/1999 - |
| 16-22-109-001-0000 | 1403 S KILBOURN AVE | Owned by City - | RT-4 | 24 NORTH LAWNDALE | Unverified | |
| 16-22-109-020-0000 | 1453 S KILBOURN AVE | Owned by City - | RT-4 | 24 NORTH LAWNDALE | Unverified | - |
| 16-15-414-004-0000 | 809 S KARLOV AVE | Owned by City - | RS-3 | 24 WEST GARFIELD PARK | Unverified | - |
| 16-22-213-011-0000 | 1326 S KARLOV AVE | Owned by City - | RT-4 | 24 NORTH LAWNDALE | Unverified | - |
| 16-14-328-002-0000 16-14-328-003-0000 | 1139 S INDEPENDENCE BLVD 1141 S INDEPENDENCE BLVD | Owned by City - Owned by City - | RT-4 RT-4 | 24 NORTH LAWNDALE 24 NORTH LAWNDALE | Unverified Unverified | |
| 16-23-212-011-0000 | 1327 S SPAULDING AVE | Owned by City - | RT-4 | 24 NORTH LAWNDALE | Unverified | - |
| 16-24-100-024-0000 | 1251 S KEDZIE AVE | Owned by City - | B3-3 | 24 NORTH LAWNDALE | Unverified | - |
| 16-24-100-011-0000 | 1219 S KEDZIE AVE | Owned by City - | B3-3 | 24 NORTH LAWNDALE | Unverified | - |
| 16-22-110-015-0000 | 1443 S KENNETH AVE | Owned by City - | RT-4 M1-2 | 24 NORTH LAWNDALE 24 AUSTIN | Unverified Unverified | - |
| 16-15-300-038-0000 16-22-116-011-0000 | 608 S KILPATRICK AVE 1527 S KILBOURN AVE | Owned by City - Owned by City - | RT-4 | 24 NORTH LAWNDALE | Unverified | |
| | | , | | | | |

| 46 22 206 020 0000 | 4353 C KARLOV AVE | Ownered by City | DT 4 | 24 NORTH ANADALE | Manifilad | 2/40/4004 |
|------------------------------------------|-----------------------------------------------|------------------------------------|--------------|--------------------------------------------|------------------------------------------|----------------------------|
| 16-22-206-020-0000 16-23-100-004-0000 | 1253 S KARLOV AVE 3949 W ROOSEVELT RD | Owned by City - Owned by City - | RT-4 B3-2 | 24 NORTH LAWNDALE 24 NORTH LAWNDALE | Verified Unverified | 3/19/1991 - |
| 16-15-117-015-0000 | 4634 W VAN BUREN ST | Owned by City - Owned by City - | M1-2 | 24 AUSTIN | Unverified | |
| 16-15-117-022-0000 | 4616 W VAN BUREN ST | Owned by City - | M1-2 | 24 AUSTIN | Unverified | _ |
| 16-14-404-021-0000 | 3517 W FLOURNOY ST | Owned by City - | RT-4 | 24 EAST GARFIELD PARK | Unverified | _ |
| 16-22-200-024-0000 | 1253 S KOSTNER AVE | Owned by City - | RT-4 | 24 NORTH LAWNDALE | Unverified | |
| 16-22-200-026-0000 | 1259 S KOSTNER AVE | Owned by City - | RT-4 | 24 NORTH LAWNDALE | Unverified | |
| 20-07-404-043-0000 | 3451 W HARRISON ST | Owned by City - | M1-3 | 24 EAST GARFIELD PARK | Verified | 2/12/2019 - |
| 16-23-113-001-0000 | 1303 S MILLARD AVE | Owned by City - | RT-4 | 24 NORTH LAWNDALE | Partially Verified | 2/9/1976 - |
| 16-24-106-011-0000 16-22-404-019-0000 | 3147 W 15TH PL 1631 S KEELER AVE | Owned by City - | RM-5 RS-3 | 24 NORTH LAWNDALE 24 NORTH LAWNDALE | Unverified Verified | 1/23/2006 - |
| 16-22-404-019-0000 | 1554 S KOLIN AVE | Owned by City - Owned by City - | RT-4 | 24 NORTH LAWNDALE 24 NORTH LAWNDALE | Unverified | 1/23/2006 - |
| 16-22-224-014-0000 | 1543 S KOLIN AVE | Owned by City - | RT-4 | 24 NORTH LAWNDALE | Unverified | _ |
| 16-22-225-006-0000 | 1519 S KILDARE AVE | Owned by City - | RT-4 | 24 NORTH LAWNDALE | Unverified | _ |
| 16-22-219-026-0000 | 1422 S KEDVALE AVE | Owned by City - | RT-4 | 24 NORTH LAWNDALE | Unverified | _ |
| 16-22-219-028-0000 | 1430 S KEDVALE AVE | Owned by City - | RT-4 | 24 NORTH LAWNDALE | Unverified | _ |
| 16-14-426-002-0000 | 1137 S CENTRAL PARK AVE | Owned by City - | RT-4 | 24 NORTH LAWNDALE | Unverified | |
| 16-14-426-014-0000 | 3521 W GRENSHAW ST | Owned by City - | PD 793 | 24 NORTH LAWNDALE | Unverified | |
| 16-14-426-018-0000 | 1136 S ST LOUIS AVE | Owned by City - | PD 793 | 24 NORTH LAWNDALE | Unverified | |
| 16-23-126-033-0000 | 3732 W 16TH ST | Owned by City - | B3-2 | 24 NORTH LAWNDALE | Unverified | |
| 16-23-128-014-0000 | 1539 S LAWNDALE AVE | Owned by City - | RT-4 | 24 NORTH LAWNDALE | Unverified | |
| 16-23-129-038-0000 | 1548 S CENTRAL PARK AVE | Owned by City - | RT-4 | 24 NORTH LAWNDALE | Unverified | |
| 16-23-408-030-0000 | 1828 S ST LOUIS AVE | Owned by City - | RT-4 | 24 NORTH LAWNDALE | Verified | 6/15/1988 - |
| 16-23-425-011-0000 | 2127 S HOMAN AVE | Owned by City - | RT-4 RT-4 | 24 SOUTH LAWNDALE | Unverified | |
| 16-23-416-052-0000 16-23-322-034-0000 | 2102 S ST LOUIS AVE 3748 W OGDEN AVE | Owned by City - Owned by City - | C1-2 | 24 NORTH LAWNDALE 24 NORTH LAWNDALE | Unverified Unverified | |
| 16-23-418-052-0000 | 1950 S HOMAN AVE | Owned by City - | RT-4 | 24 NORTH LAWNDALE | Unverified | |
| 16-24-309-006-0000 | 2021 S ALBANY AVE | Owned by City - | M1-2 | 24 SOUTH LAWNDALE | Unverified | |
| 16-24-309-005-0000 | 2019 S ALBANY AVE | Owned by City - | M1-2 | 24 SOUTH LAWNDALE | Unverified | _ |
| 16-23-320-009-0000 | 1927 S AVERS AVE | Owned by City - | RT-4 | 24 NORTH LAWNDALE | Unverified | _ |
| 16-24-303-014-0000 | 1935 S KEDZIE AVE | Owned by City - | B3-2 | 24 NORTH LAWNDALE | Unverified | |
| 16-24-304-011-0000 | 1923 S TROY ST | Owned by City - | RT-4 | 24 NORTH LAWNDALE | Unverified | |
| 16-24-303-027-0000 | 1916 S TROY ST | Owned by City - | RT-4 | 24 NORTH LAWNDALE | Verified | 2/2/1998 - |
| 16-23-308-038-0000 | 1852 S HARDING AVE | Owned by City - | RT-4 | 24 NORTH LAWNDALE | Unverified | |
| 16-23-408-042-0000 | 3510 W OGDEN AVE | Owned by City - | C1-2 | 24 NORTH LAWNDALE | Unverified | |
| 16-23-408-017-0000 | 1847 S DRAKE AVE | Owned by City - | RT-4 | 24 NORTH LAWNDALE | Unverified | |
| 16-23-308-023-0000 | 1808 S HARDING AVE | Owned by City - | RT-4 | 24 NORTH LAWNDALE | Unverified | |
| 16-23-407-001-0000 | 1601 S SAWYER AVE | Owned by City - | B3-2 | 24 NORTH LAWNDALE | Unverified | |
| 16-23-227-022-0000 | 1557 S CHRISTIANA AVE | Owned by City - | B3-2 | 24 NORTH LAWNDALE | Unverified | |
| 16-14-422-017-0000 | 3534 W GRENSHAW ST | Owned by City - | RT-4 | 24 NORTH LAWNDALE | Unverified | |
| 16-23-303-005-0000 | 1613 S AVERS AVE | Owned by City - | RT-4 RT-4 | 24 NORTH LAWNDALE | Unverified | |
| 16-23-208-002-0000 16-23-114-025-0000 | 1321 S CENTRAL PARK AVE 1418 S HARDING AVE | Owned by City - Owned by City - | RT-4 | 24 NORTH LAWNDALE 24 NORTH LAWNDALE | Unverified Unverified | |
| 16-23-209-032-0000 | 1332 S HOMAN AVE | Owned by City - Owned by City - | RT-4 | 24 NORTH LAWNDALE | Unverified | |
| 16-24-101-023-0000 | 1247 S TROY ST | Owned by City - | RM-5 | 24 NORTH LAWNDALE | Verified | 1/14/2001 - |
| 16-23-201-017-0000 | 1229 S ST LOUIS AVE | Owned by City - | RT-4 | 24 NORTH LAWNDALE | Unverified | |
| 16-23-106-009-0000 | 1215 S MILLARD AVE | Owned by City - | B3-2 | 24 NORTH LAWNDALE | Unverified | |
| 16-24-101-026-0000 | 1257 S TROY ST | Owned by City - | RM-5 | 24 NORTH LAWNDALE | Unverified | |
| 16-24-103-001-0000 | 1301 S TROY ST | Owned by City - | RM-5 | 24 NORTH LAWNDALE | Unverified | |
| 16-24-103-023-0000 | 1318 S ALBANY AVE | Owned by City - | RM-5 | 24 NORTH LAWNDALE | Verified | 10/15/2004 - |
| 16-15-412-005-0000 | 4047 W FIFTH AVE | Owned by City - | RT-4 | 24 WEST GARFIELD PARK | Verified | 11/9/2001 - |
| 16-24-103-029-0000 | 1336 S ALBANY AVE | Owned by City - | RM-5 | 24 NORTH LAWNDALE | Verified | 3/22/1991 - |
| 16-22-106-005-0000 | 1256 S KILBOURN AVE | Owned by City - | M2-3 | 24 NORTH LAWNDALE | Verified | 2/27/2003 - |
| 16-23-227-026-0000 | 1514 S SPAULDING AVE | Owned by City - | RT-4 | 24 NORTH LAWNDALE | Partially Verified | |
| 16-23-221-028-0000 | 1434 S KEDZIE AVE | Owned by City - | B3-2 | 24 NORTH LAWNDALE | Partially Verified | |
| 16-23-221-027-0000 | 1432 S KEDZIE AVE | Owned by City - | B3-2 | 24 NORTH LAWNDALE | | |
| 16-23-220-010-0000 | 1421 S SPAULDING AVE | Owned by City - | RT-4 | 24 NORTH LAWNDALE | Partially Verified | |
| 16-23-219-008-0000 16-24-102-007-0000 | 1419 S CHRISTIANA AVE 1315 S KEDZIE AVE | Owned by City - Owned by City - | RT-4 B3-3 | 24 NORTH LAWNDALE 24 NORTH LAWNDALE | Partially Verified Partially Verified | |
| 16-22-205-043-0000 | 1254 S KARLOV AVE | Owned by City - | RT-4 | 24 NORTH LAWNDALE | Verified | 2/28/1978 - |
| 16-23-410-010-0000 | 3414 W OGDEN AVE | Owned by City - | C1-2 | 24 NORTH LAWNDALE | Verified | 11/5/1996 - |
| 16-22-227-001-0000 | 1501 S KEELER AVE | Owned by City - | RT-4 | 24 NORTH LAWNDALE | Partially Verified | 1/14/1988 - |
| 16-23-422-002-0000 | 1903 S SAWYER AVE | Owned by City - | RT-4 | 24 NORTH LAWNDALE | Partially Verified | |
| 16-23-311-046-0000 | 1858 S HAMLIN AVE | Owned by City - | RT-4 | 24 NORTH LAWNDALE | Partially Verified | |
| 16-14-327-001-0000 | 3861 W GRENSHAW ST | Owned by City - | RT-4 | 24 NORTH LAWNDALE | Partially Verified | 11/8/1973 - |
| 16-23-406-011-0000 | 1627 S SPAULDING AVE | Owned by City - | RT-4 | 24 NORTH LAWNDALE | Partially Verified | |
| 16-24-106-021-0000 | 3146 W 16TH ST | Owned by City - | RM-5 | 24 NORTH LAWNDALE | Partially Verified | |
| 16-23-208-001-0000 | 1315 S CENTRAL PARK AVE | Owned by City - | RT-4 | 24 NORTH LAWNDALE | Verified | 10/15/2004 - |
| 16-13-316-027-0000 | 3101 W ARTHINGTON ST | Owned by City - | RT-4 | 24 EAST GARFIELD PARK | Unverified | |
| 16-23-318-013-0000 | 2101 S HARDING AVE | Owned by City - | RT-4 | 24 NORTH LAWNDALE | Verified | 1/28/2010 - |
| 16-15-410-011-0000 16-22-211-036-0000 | 747 S KEELER AVE 1334 S KEELER AVE | Owned by City - Owned by City - | RS-3 RT-4 | 24 WEST GARFIELD PARK 24 NORTH LAWNDALE | Unverified Unverified | |
| 16-13-308-012-0000 | 3141 W LEXINGTON ST | Owned by City - | RT-4 | 24 EAST GARFIELD PARK | Unverified | |
| 16-22-106-004-0000 | 1318 S KILBOURN AVE | Owned by City - | M3-3 | 24 NORTH LAWNDALE | Verified | 6/3/1999 - |
| 16-22-106-017-0000 | 1318 S KILBOURN AVE | Owned by City - | M3-3 | 24 NORTH LAWNDALE | Verified | 6/3/1999 - |
| 16-22-204-002-0000 | 4153 W ROOSEVELT RD | Owned by City - | C1-2 | 24 NORTH LAWNDALE | Unverified | |
| 16-15-415-002-0000 | 4325 W FIFTH AVE | Owned by City - | PD 1351 | 24 NORTH LAWNDALE | Unverified | |
| 16-14-327-033-0000 | 1144 S INDEPENDENCE BLVD | Owned by City - | RT-4 | 24 NORTH LAWNDALE | Unverified | |
| 16-23-204-029-0000 | 1230 S CHRISTIANA AVE | Owned by City - | RT-4 | 24 NORTH LAWNDALE | Unverified | |
| 16-22-109-029-0000 | 1414 S KENNETH AVE | Owned by City - | RT-4 | 24 NORTH LAWNDALE | Unverified | |
| 16-22-116-004-0000 | 1509 S KILBOURN AVE | Owned by City - | RT-4 | 24 NORTH LAWNDALE | Unverified | |
| 16-22-208-016-0000 | 1341 S KOSTNER AVE | Owned by City - | RT-4 | 24 NORTH LAWNDALE | Unverified | |
| 16-14-410-038-0000 | 3352 W POLK ST | Owned by City - | PD 535 | 24 EAST GARFIELD PARK | Verified | 8/20/2009 - |
| 16-14-403-018-0000 | 3240 W FLOURNOY ST | Owned by City - | RT-4 | 24 EAST GARFIELD PARK 24 AUSTIN | Unverified | |
| 16-15-312-011-0000 16-15-312-030-0000 | 4735 W ARTHINGTON ST 4722 W FIFTH AVE | Owned by City - Owned by City - | M1-2 M1-2 | 24 AUSTIN 24 AUSTIN | Unverified Unverified | |
| 16-14-421-010-0000 | 1012 S KEDZIE AVE | Owned by City - | M1-2 M1-2 | 24 NORTH LAWNDALE | Partially Verified | 9/22/1989 - |
| 16-14-308-032-0000 | 3620 W LEXINGTON ST | Owned by City - | RT-4 | 24 EAST GARFIELD PARK | Verified | 7/27/2017 - |
| 16-15-411-005-0000 | 4113 W FIFTH AVE | Owned by City - | RT-4 | 24 WEST GARFIELD PARK | Unverified | |
| 16-13-316-034-0000 | 3128 W TAYLOR ST | Owned by City - | C1-2 | 24 EAST GARFIELD PARK | Partially Verified | 12/15/1978 - |
| 16-22-208-036-0000 | 4342 W 14TH ST | Owned by City - | RT-4 | 24 NORTH LAWNDALE | Partially Verified | 3/19/1987 - |
| 16-14-422-027-0000 | 1120 S ST LOUIS AVE | Owned by City - | RT-4 | 24 NORTH LAWNDALE | Partially Verified | 10/28/1971 - |
| 16-22-110-007-0000 | 1419 S KENNETH AVE | Owned by City - | RT-4 | 24 NORTH LAWNDALE | Partially Verified | 5/20/1982 - |
| 16-23-215-016-0000 | 1441 S DRAKE AVE | Owned by City - | RT-4 | 24 NORTH LAWNDALE | Partially Verified | - |
| 16-22-201-028-0000 | 1216 S KILDARE AVE | Owned by City - | RT-4 | 24 NORTH LAWNDALE | Partially Verified | 8/20/1976 - |
| 16-15-415-016-0000 | 1129 S KOSTNER AVE | Owned by City - | PD 1352 | 24 NORTH LAWNDALE | Partially Verified | 12/30/1998 - |
| 16-22-117-005-0000 | 1513 S KENNETH AVE | Owned by City - | RT-4 | 24 NORTH LAWNDALE | Unverified | |
| 16-23-106-038-0000 | 1244 S CENTRAL PARK AVE | Owned by City - | RT-4 | 24 NORTH LAWNDALE | Unverified | - 40/4/40=0 |
| 16-14-422-019-0000 16-13-312-039-0000 | 3526 W GRENSHAW ST 3112 W ARTHINGTON ST | Owned by City - Owned by City - | RT-4 RT-4 | 24 NORTH LAWNDALE 24 EAST GARFIELD PARK | Partially Verified Partially Verified | 10/4/1976 - 11/9/1987 - |
| 16-13-312-039-0000 | 1650 S KARLOV AVE | Owned by City - | RS-3 | 24 NORTH LAWNDALE | Unverified | - 11/2/120/ - |
| | · · · · · · · · · · · · · · · · · · · | | | | | |

| 16-15-425-016-0000 | 925 S KILDARE AVE | Owned by City - | M1-2 | 24 WEST GARFIELD PARK | Partially Verified | 1/14/1999 - |
|------------------------------------------|----------------------------------------------------------------|-------------------------------------------------|-----------------|--------------------------------------------|--------------------------------------------|----------------------------|
| 16-23-224-030-0000 | 1524 S TRUMBULL AVE | Owned by City - | RT-4 | 24 NORTH LAWNDALE | Unverified - | |
| 16-13-316-016-0000 | 3131 W ARTHINGTON ST | Owned by City - | RT-4 | 24 EAST GARFIELD PARK | Partially Verified | 1/20/1977 - |
| 16-15-412-026-0000 | 4034 W LEXINGTON ST | Owned by City - | RS-3 | 24 WEST GARFIELD PARK | Unverified - | - |
| 16-23-223-001-0000 | 1501 S DRAKE AVE | Owned by City - Owned by City - | RT-4 M1-1 | 24 NORTH LAWNDALE 24 WEST GARFIELD PARK | Partially Verified - Unverified - | ≘ |
| 16-15-418-042-0000 16-23-215-013-0000 | 4004 W TAYLOR ST 1437 S DRAKE AVE | Owned by City - | RT-4 | 24 NORTH LAWNDALE | Partially Verified - | - |
| 16-23-110-035-0000 | 1356 S INDEPENDENCE BLVD | Owned by City - | RT-4 | 24 NORTH LAWNDALE | Partially Verified | 9/7/1989 - |
| 16-22-215-019-0000 | 1335 S KOMENSKY AVE | Owned by City - | RT-4 | 24 NORTH LAWNDALE | Partially Verified | 1/30/1975 - |
| 16-23-223-003-0000 | 1505 S DRAKE AVE | Owned by City - | RT-4 | 24 NORTH LAWNDALE | Partially Verified - | - |
| 16-15-316-043-0000 16-23-215-018-0000 | 4522 W FIFTH AVE 1445 S DRAKE AVE | Owned by City - Owned by City - | M1-1 RT-4 | 24 WEST GARFIELD PARK 24 NORTH LAWNDALE | Partially Verified Partially Verified - | 8/24/1979 - |
| 16-14-301-009-0000 | 3936 W FLOURNOY ST | Owned by City - | RT-4 | 24 WEST GARFIELD PARK | Partially Verified | 11/13/1974 - |
| 16-14-303-026-0000 | 3724 W FLOURNOY ST | Owned by City - | C1-1 | 24 EAST GARFIELD PARK | Unverified - | ,, |
| 16-14-401-041-0000 | 610 S HOMAN AVE | Owned by City - | M1-3 | 24 EAST GARFIELD PARK | Partially Verified | 1/15/1999 - |
| 16-23-110-033-0000 | 1344 S INDEPENDENCE BLVD | Owned by City - | RT-4 | 24 NORTH LAWNDALE | Partially Verified | 5/23/1978 - |
| 16-22-220-041-0000 | 1456 S KARLOV AVE | Owned by City - | RT-4 | 24 NORTH LAWNDALE | Partially Verified | 7/31/1979 - |
| 16-15-416-023-0000 16-23-117-021-0000 | 4226 W TAYLOR ST 1402 S INDEPENDENCE BLVD | Owned by City - Owned by City - | M1-2 RT-4 | 24 WEST GARFIELD PARK 24 NORTH LAWNDALE | Unverified - Partially Verified | 12/3/1974 - |
| 16-14-313-026-0000 | 3952 W ARTHINGTON ST | Owned by City - | C1-2 | 24 WEST GARFIELD PARK | Partially Verified | 6/12/1984 - |
| 16-22-110-024-0000 | 1406 S KOSTNER AVE | Owned by City - | RT-4 | 24 NORTH LAWNDALE | Partially Verified | 1/4/1972 - |
| 16-15-425-017-0000 | 915 S KILDARE AVE | Owned by City - | M1-2 | 24 WEST GARFIELD PARK | Partially Verified | 1/14/1999 - |
| 16-14-313-027-0000 | 3950 W ARTHINGTON ST | Owned by City - | RT-4 | 24 WEST GARFIELD PARK | Partially Verified | 1/30/1975 - |
| 16-13-316-021-0000 | 3119 W ARTHINGTON ST | Owned by City - | RT-4 | 24 EAST GARFIELD PARK | Partially Verified | 9/17/1986 - |
| 16-13-325-034-0000 16-22-115-038-0000 | 1140 S ALBANY AVE 4512 W 16TH ST | Owned by City - Owned by City - | RT-4 M1-2 | 24 NORTH LAWNDALE 24 NORTH LAWNDALE | Partially Verified Unverified - | 11/17/1969 - |
| 16-22-226-027-0000 | 1512 S KEELER AVE | Owned by City - | RT-4 | 24 NORTH LAWNDALE | Partially Verified | 6/20/1978 - |
| 16-15-418-043-0000 | 4002 W TAYLOR ST | Owned by City - | M1-1 | 24 WEST GARFIELD PARK | Unverified - | - |
| 16-15-409-001-0000 | 4229 W FIFTH AVE | Owned by City - | RT-4 | 24 WEST GARFIELD PARK | Unverified - | - |
| 16-23-108-030-0000 | 1342 S SPRINGFIELD AVE | Owned by City - | RT-4 | 24 NORTH LAWNDALE | Partially Verified | 8/19/1977 - |
| 16-15-415-022-0000 16-23-215-029-0000 | 1101 S KOSTNER AVE 1444 S ST LOUIS AVE | Owned by City - Owned by City - | PD 1352 RT-4 | 24 NORTH LAWNDALE 24 NORTH LAWNDALE | Partially Verified Partially Verified - | 4/13/1995 - |
| 16-23-114-024-0000 | 1414 S HARDING AVE | Owned by City - | RT-4 | 24 NORTH LAWNDALE | Unverified - | - |
| 16-13-325-035-0000 | 1144 S ALBANY AVE | Owned by City - | B3-3 | 24 NORTH LAWNDALE | Partially Verified | 6/17/1969 - |
| 16-22-203-039-0000 | 1250 S KEELER AVE | Owned by City - | RT-4 | 24 NORTH LAWNDALE | Partially Verified | 9/5/1979 - |
| 16-22-406-039-0000 | 4043 W 16TH ST | Owned by City - | B3-2 | 24 NORTH LAWNDALE | Partially Verified | 8/19/1977 - |
| 16-15-427-038-0000 | 4110 W ROOSEVELT RD | Owned by City - | C1-2 | 24 NORTH LAWNDALE | Partially Verified | 8/21/1974 - |
| 16-23-400-065-0000 16-22-406-001-0000 | 1658 S DRAKE AVE | Owned by City - | RT-4 B3-2 | 24 NORTH LAWNDALE 24 NORTH LAWNDALE | Unverified - Unverified - | - |
| 16-22-406-001-0000 | 4055 W 16TH ST 4126 W FIFTH AVE | Owned by City - Owned by City - | RT-4 | 24 WEST GARFIELD PARK | Partially Verified - | - |
| 16-15-407-022-0000 | 619 S KARLOV AVE | Owned by City - | RT-4 | 24 WEST GARFIELD PARK | Partially Verified | 9/2/1986 - |
| 16-23-217-007-0000 | 1427 S TRUMBULL AVE | Owned by City - | RT-4 | 24 NORTH LAWNDALE | Partially Verified - | - |
| 16-22-207-021-0000 | 1259 S KOMENSKY AVE | Owned by City - | RT-4 | 24 NORTH LAWNDALE | Partially Verified | 2/11/1972 - |
| 16-15-417-036-0000 | 4116 W TAYLOR ST | Owned by City - | M1-1 | 24 WEST GARFIELD PARK | Partially Verified | 1/2/1973 - |
| 16-22-230-038-0000 | 4012 W 16TH ST | Owned by City - | B3-2 B3-1 | 24 NORTH LAWNDALE | Partially Verified | 4/25/1972 - |
| 16-22-223-035-0000 16-23-214-027-0000 | 1558 S KOLIN AVE 1442 S DRAKE AVE | Owned by City - Owned by City - | B3-1 RT-4 | 24 NORTH LAWNDALE 24 NORTH LAWNDALE | Partially Verified Partially Verified - | 11/14/1989 - |
| 16-23-105-001-0000 | 3659 W ROOSEVELT RD | Owned by City - | B3-2 | 24 NORTH LAWNDALE | Partially Verified | 9/28/1989 - |
| 16-14-303-025-0000 | 615 S INDEPENDENCE BLVD | Owned by City - | B3-3 | 24 EAST GARFIELD PARK | Unverified - | |
| 16-13-308-040-0000 | 3116 W POLK ST | Owned by City - | RT-4 | 24 EAST GARFIELD PARK | Partially Verified | 11/18/1969 - |
| 16-15-125-024-0000 | 4746 W HARRISON ST | Owned by City - | M1-2 | 24 AUSTIN | Partially Verified | 4/23/1987 - |
| 16-23-104-033-0000 16-14-300-002-0000 | 1252 S LAWNDALE AVE 3955 W FIFTH AVE | Owned by City - Owned by City - | RT-4 C1-2 | 24 NORTH LAWNDALE 24 WEST GARFIELD PARK | Partially Verified Partially Verified | 7/10/1975 - 4/23/2002 - |
| 16-15-425-003-0000 | 1151 S KOSTNER AVE | Owned by City - | PD 1352 | 24 NORTH LAWNDALE | Partially Verified | 5/8/1998 - |
| 16-22-204-030-0000 | 1232 S KEDVALE AVE | Owned by City - | RT-4 | 24 NORTH LAWNDALE | Unverified - | - |
| 16-23-127-016-0000 | 1545 S RIDGEWAY AVE | Owned by City - | RT-4 | 24 NORTH LAWNDALE | Unverified - | - |
| 16-23-202-004-0000 | 1253 S CENTRAL PARK AVE | Owned by City - | RT-4 | 24 NORTH LAWNDALE | Partially Verified - | - |
| 16-23-124-001-0000 16-14-500-074-0000 | 1501 S SPRINGFIELD AVE 3608 W FLOURNOY ST | Owned by City - Owned by City - | RT-4 RT-4 | 24 NORTH LAWNDALE 24 EAST GARFIELD PARK | Partially Verified Unverified - | 7/21/1980 - |
| 16-23-306-012-0000 | 1641 S LAWNDALE AVE | Owned by City - | RT-4 | 24 NORTH LAWNDALE | Partially Verified - | - |
| 16-14-422-009-0000 | 3531 W FILLMORE ST | Owned by City - | M1-2 | 24 NORTH LAWNDALE | Partially Verified | 7/9/2018 - |
| 16-23-105-014-0000 | 1235 S LAWNDALE AVE | Owned by City - | RT-4 | 24 NORTH LAWNDALE | Partially Verified | 2/7/1980 - |
| 16-14-426-029-0000 | 3522 W ROOSEVELT RD | Owned by City - | PD 793 | 24 NORTH LAWNDALE | Partially Verified | 4/21/1969 - |
| 16-22-229-042-0000 | 4557 W 16TH ST | Owned by City - | M2-3 | 24 NORTH LAWNDALE | Partially Verified | 4/10/1972 - |
| 16-23-128-036-0000 16-13-316-024-0000 | 3640 W 16TH ST 3113 W ARTHINGTON ST | Owned by City - | B3-2 RT-4 | 24 NORTH LAWNDALE 24 EAST GARFIELD PARK | Unverified - Partially Verified | 5/22/1978 - |
| 16-15-415-014-0000 | 1125 S KOSTNER AVE | Owned by City - Owned by City - | PD 1352 | 24 NORTH LAWNDALE | Partially Verified | 6/21/1999 - |
| 16-23-300-023-0000 | 1614 S HARDING AVE | Owned by City - | RT-4 | 24 NORTH LAWNDALE | Unverified - | - |
| 16-22-223-030-0000 | 1540 S KOLIN AVE | Owned by City - | RT-4 | 24 NORTH LAWNDALE | Partially Verified | 1/6/1989 - |
| 16-22-223-019-0000 | 1500 S KOLIN AVE | Owned by City - | RT-4 | 24 NORTH LAWNDALE | Unverified - | - |
| 16-15-425-015-0000 | 4340 W ROOSEVELT RD | Owned by City - | PD 1352 | 24 NORTH LAWNDALE | Partially Verified | 5/21/1998 - |
| 16-22-211-040-0000 16-23-402-023-0000 | 1344 S KEELER AVE 1606 S TRUMBULL AVE | Owned by City - Owned by City - | RT-4 RT-4 | 24 NORTH LAWNDALE 24 NORTH LAWNDALE | Partially Verified Partially Verified - | 3/1/1973 - |
| 16-23-121-020-0000 | 1423 S MILLARD AVE | Owned by City - | RT-4 | 24 NORTH LAWNDALE | Partially Verified | 4/8/1972 - |
| 16-15-312-025-0000 | 4704 W FIFTH AVE | Owned by City - | M1-2 | 24 AUSTIN | Unverified - | - |
| 16-15-412-018-0000 | 4009 W FIFTH AVE | Owned by City - | B3-2 | 24 WEST GARFIELD PARK | Unverified - | - |
| 16-22-208-039-0000 | 4334 W 14TH ST | Owned by City - | RT-4 | 24 NORTH LAWNDALE | Partially Verified | 9/19/1972 - |
| 16-14-324-045-0000 | 1122 S INDEPENDENCE BLVD | Owned by City - | RT-4 | 24 NORTH LAWNDALE | Unverified - | - |
| 16-15-425-002-0000 16-23-117-007-0000 | 1147 S KOSTNER AVE 1421 S AVERS AVE | Owned by City - Owned by City - | PD 1352 RT-4 | 24 NORTH LAWNDALE 24 NORTH LAWNDALE | Partially Verified Partially Verified | 5/8/1998 - 9/20/1976 - |
| 16-23-215-028-0000 | 1442 S ST LOUIS AVE | Owned by City - | RT-4 | 24 NORTH LAWNDALE | Partially Verified - | 5/20/15/0 |
| 16-22-227-018-0000 | 1504 S KEDVALE AVE | Owned by City - | RT-4 | 24 NORTH LAWNDALE | Partially Verified | 12/10/1979 - |
| 16-23-201-018-0000 | 1231 S ST LOUIS AVE | Owned by City - | RT-4 | 24 NORTH LAWNDALE | Partially Verified - | = |
| 16-14-422-018-0000 | 3530 W GRENSHAW ST | Owned by City - | RT-4 | 24 NORTH LAWNDALE | Partially Verified | 5/1/1984 - |
| 16-23-126-013-0000 | 1547 S HAMLIN AVE | Owned by City - | RT-4 | 24 NORTH LAWNDALE | Partially Verified | 12/16/1974 - |
| 16-23-115-014-0000 16-23-402-024-0000 | 1427 S HARDING AVE 1608 S TRUMBULL AVE | Owned by City - Owned by City - | RT-4 RT-4 | 24 NORTH LAWNDALE 24 NORTH LAWNDALE | Partially Verified Unverified - | 4/14/1972 - |
| 16-15-416-024-0000 | 4224 W TAYLOR ST | Owned by City - | M1-2 | 24 WEST GARFIELD PARK | Unverified - | - |
| 16-22-207-020-0000 | 1255 S KOMENSKY AVE | Owned by City - | RT-4 | 24 NORTH LAWNDALE | Partially Verified | 5/21/1970 - |
| 16-23-129-004-0000 | 1511 S MILLARD AVE | Owned by City - | RT-4 | 24 NORTH LAWNDALE | Partially Verified - | - |
| 16-23-114-034-0000 | 1438 S HARDING AVE | Owned by City - | RT-4 | 24 NORTH LAWNDALE | Unverified - | - |
| 16-23-300-025-0000 16-15-410-010-0000 | 1616 S HARDING AVE 743 S KEELER AVE | Owned by City - Owned by City - | RT-4 RS-3 | 24 NORTH LAWNDALE 24 WEST GARFIELD PARK | Partially Verified - Partially Verified | - 2/21/1985 - |
| 16-15-312-027-0000 | 4736 W FIFTH AVE | Owned by City - | M1-2 | 24 AUSTIN | Unverified - | |
| 16-15-413-027-0000 | 736 S PULASKI RD | Owned by City - | B3-2 | 24 WEST GARFIELD PARK | Unverified - | - |
| 16-13-316-020-0000 | | Owned by City - | RT-4 | 24 EAST GARFIELD PARK | Partially Verified | 2/28/1978 - |
| | 3123 W ARTHINGTON ST | | | | | |
| 16-23-117-035-0000 | 1446 S HAMLIN AVE | Owned by City - | RT-4 | 24 NORTH LAWNDALE | Partially Verified | 7/23/1985 - |
| 16-23-121-018-0000 | 1446 S HAMLIN AVE 1447 S MILLARD AVE | Owned by City - Owned by City - | RT-4 | 24 NORTH LAWNDALE | Partially Verified | 7/23/1985 - 7/24/1981 - |
| 16-23-121-018-0000 16-23-217-009-0000 | 1446 S HAMLIN AVE 1447 S MILLARD AVE 1433 S TRUMBULL AVE | Owned by City - Owned by City - Owned by City - | RT-4 RT-4 | 24 NORTH LAWNDALE 24 NORTH LAWNDALE | Partially Verified Partially Verified - | 7/24/1981 - |
| 16-23-121-018-0000 | 1446 S HAMLIN AVE 1447 S MILLARD AVE | Owned by City - Owned by City - | RT-4 | 24 NORTH LAWNDALE | Partially Verified | |

| 16-22-203-029-0000 16-23-208-003-0000 16-13-312-041-0000 | | | | | | |
|-----------------------------------------------------------------------------------------------------------------------------------------------------------------------------------------------------------------------------------------------------------------------------------------------------------------------------------------------------------------------------------------------------------------------------------------------------------------------------------------------------------------------------------------------------------------------------------------------------------------------------------------------------------------------------------------------------------------------------------------------------------------------------------------------------------------------------------------------------------------------------------------------------------------------------------------------------------------------------------------------------------------------------------------------------------------------------------------------------------------------------------------------------------------------------------------------------------------------------------------------------------------|----------------------------------------------------------------------------------------------------------------------------------------------------------------------------------------------------------------------------------------------------------------------------------------------------------------------------------------------------------------------------------------------------------------------------------------------------------------------------------------------------------------------------------------------------------------------------------------------------------------------------------------------------------------------------------------------------------------------------------------------------------------------------------------------------------------------------------------------------------------------------------|-----------------------------------------------------------------------------------------------------------------------------------------------------------------------------------------------------------------------------------------------------------------------------------------------------------------------------------------------------------------------------------------------------------------------------------------------------------------------------------------------------------------------------------------------------------------------------------------------------------------------------------------------------------------------------------------------------------------------------------------------------------------------------------------------------------------------------------------------------------------------------------------------------------------------------------------------------------------------------------------------------------------------------------|----------------------------------------------------------------------------------------------------------------------|--------------------------------------------------------------------------------------------------------------------------------------------------------------------------------------------------------------------------------------------------------------------------------------------------------------------------------------------------------------------------------------------------------------------------------------------------------------------------------------------------------------------------------------------------------------------------------------------------------------------------------------------------------------------------------------------------------------------------------------------------------------------------------------------------------------------------------------------------------------------------------------------------------------------------------------------------------------------------------------------------------------------------------------------------------------------------------------------------------------------------------------------------------------------------------------------------------------------------------------------------------------------------------------------------------------------------------------------------------------------------------------------------------------------------------------------------------------------------------------------------------------------------------------------------------------------------------------------------------------------------------------------------------------------------------------------------------------------------------------------------------------------------------------------------------------------------------------------------------------------------------------------------------------------------------------------------------------------------------------------------------------------------------------------------------------------------------------------------------------------------------|-----------------------------------------------------------------------------------------------------------------------------------------------------------------------------------------------------------------------------------------------------------------------------------------------------------------------------------------------------------------------------------------------------------------------------------------------------------------------------------------------------------------------------------------------------------------------------------------------------------------------------------------------------------------------------------------------------------------------------------------------------------------------------------------------------------------------------------------------------------------------------------------------------------------------------------------------------------------------------------------------------------------------------------------------------------------------------------------------------------------------------------------------------------------------------------------------------------------------------------------------------------------------------------------------------------------------------------------------------------------------------------------------------|----------------------------------------------------------------------------------------------------------------------------------------------------------------|
| | 1220 S KEELER AVE | Owned by City - | RT-4 RT-4 | 24 NORTH LAWNDALE | Partially Verified | 5/11/1982 - |
| 10 13 312 041 0000 | 1323 S CENTRAL PARK AVE 3108 W ARTHINGTON ST | Owned by City - Owned by City - | RT-4 | 24 NORTH LAWNDALE 24 EAST GARFIELD PARK | Unverified - Partially Verified | 10/1/1973 - |
| 16-15-312-031-0000 | 4718 W FIFTH AVE | Owned by City - | M1-2 | 24 AUSTIN | Unverified - | 10/1/19/3 |
| 16-22-110-025-0000 | 1408 S KOSTNER AVE | Owned by City - | RT-4 | 24 NORTH LAWNDALE | Partially Verified | 2/9/1976 - |
| 16-15-121-003-0000 | 411 S CICERO AVE | Owned by City - | B3-2 | 24 AUSTIN | Partially Verified | 6/12/1980 - |
| 16-23-123-018-0000 | 1500 S SPRINGFIELD AVE | Owned by City - | RT-4 | 24 NORTH LAWNDALE | Partially Verified | 1/14/1986 - |
| 16-22-405-012-0000 | 1617 S KEDVALE AVE | Owned by City - | RS-3 | 24 NORTH LAWNDALE | Unverified - | = |
| 16-23-225-021-0000 | 1500 S HOMAN AVE | Owned by City - | RT-4 | 24 NORTH LAWNDALE | Partially Verified - | - |
| 16-23-403-010-0000 | 1631 S TRUMBULL AVE | Owned by City - | RT-4 | 24 NORTH LAWNDALE | Unverified - | - |
| 16-23-208-022-0000 | 3534 W DOUGLAS BLVD | Owned by City - | RT-4 | 24 NORTH LAWNDALE | Partially Verified - | - |
| 16-23-214-016-0000 | 3559 W DOUGLAS BLVD | Owned by City - | RT-4 | 24 NORTH LAWNDALE | Unverified - | - |
| 16-23-303-045-0000 | 1658 S HAMLIN AVE | Owned by City - | RT-4 | 24 NORTH LAWNDALE | Partially Verified - | |
| 16-22-109-007-0000 | 1417 S KILBOURN AVE | Owned by City - | RT-4 | 24 NORTH LAWNDALE | Partially Verified | 3/1/1973 - |
| 16-23-224-040-0000 | 1554 S TRUMBULL AVE | Owned by City - | B3-2 | 24 NORTH LAWNDALE | Partially Verified - | - |
| 16-22-411-015-0000 | 4132 W 19TH ST | Owned by City - | PD 10 | 24 NORTH LAWNDALE | Unverified - | 40/22/4074 |
| 16-22-219-033-0000 | 1442 S KEDVALE AVE | Owned by City - | RT-4 | 24 NORTH LAWNDALE | Partially Verified | 10/22/1974 - 5/22/1978 - |
| 16-22-214-041-0000 | 1346 S KOMENSKY AVE | Owned by City - | RT-4 RT-4 | 24 NORTH LAWNDALE 24 NORTH LAWNDALE | Partially Verified | 5/22/1978 - |
| 16-23-129-021-0000 16-23-208-021-0000 | 1500 S CENTRAL PARK AVE 3536 W DOUGLAS BLVD | Owned by City - Owned by City - | RT-4 | 24 NORTH LAWNDALE 24 NORTH LAWNDALE | Partially Verified - Partially Verified - | - |
| 16-14-408-023-0000 | 3554 W POLK ST | Owned by City - | RT-4 | 24 EAST GARFIELD PARK | Partially Verified | 4/27/1976 - |
| 16-23-124-018-0000 | 1524 S AVERS AVE | Owned by City - | RT-4 | 24 NORTH LAWNDALE | Partially Verified | 2/26/1973 - |
| 16-23-403-028-0000 | 1618 S HOMAN AVE | Owned by City - | RT-4 | 24 NORTH LAWNDALE | Partially Verified - | -,, |
| 16-23-114-033-0000 | 1436 S HARDING AVE | Owned by City - | RT-4 | 24 NORTH LAWNDALE | Unverified - | - |
| 16-22-215-009-0000 | 1327 S KOMENSKY AVE | Owned by City - | RT-4 | 24 NORTH LAWNDALE | Partially Verified | 5/31/1972 - |
| 16-22-228-036-0000 | 4126 W 16TH ST | Owned by City - | B3-2 | 24 NORTH LAWNDALE | Partially Verified | 6/27/1989 - |
| 16-23-128-001-0000 | 1505 S LAWNDALE AVE | Owned by City - | RT-4 | 24 NORTH LAWNDALE | Partially Verified - | - |
| 16-23-106-035-0000 | 1236 S CENTRAL PARK AVE | Owned by City - | RT-4 | 24 NORTH LAWNDALE | Partially Verified | 8/6/1974 - |
| 16-23-115-039-0000 | 1448 S SPRINGFIELD AVE | Owned by City - | RT-4 | 24 NORTH LAWNDALE | Partially Verified | 6/30/1972 - |
| 16-22-404-039-0000 | 1636 S KEDVALE AVE | Owned by City - | RS-3 | 24 NORTH LAWNDALE | Unverified - | - |
| 16-22-205-007-0000 | 4103 W ROOSEVELT RD | Owned by City - | C1-2 | 24 NORTH LAWNDALE | Unverified - | - |
| 16-23-209-030-0000 | 3412 W DOUGLAS BLVD | Owned by City - | RT-4 | 24 NORTH LAWNDALE | Partially Verified - | |
| 16-15-417-048-0000 | 4101 W ARTHINGTON ST | Owned by City - | RS-3 | 24 WEST GARFIELD PARK | Partially Verified | 3/10/1982 - |
| 16-15-312-034-0000 | 4708 W FIFTH AVE | Owned by City - | M1-2 | 24 AUSTIN | Unverified - | |
| 16-22-201-044-0000 | 1256 S KILDARE AVE | Owned by City - | RT-4 | 24 NORTH LAWNDALE | Partially Verified | 3/9/1982 - |
| 16-14-319-006-0000 | 3938 W FILLMORE ST | Owned by City - | RT-4 RT-4 | 24 NORTH LAWNDALE 24 NORTH LAWNDALE | Partially Verified | 5/29/1981 - |
| 16-23-202-013-0000 16-23-128-017-0000 | 3521 W 12TH PL | Owned by City - | RT-4 | 24 NORTH LAWNDALE 24 NORTH LAWNDALE | Partially Verified - Partially Verified - | - |
| 16-23-128-017-0000 | 1504 S MILLARD AVE 1523 S KILBOURN AVE | Owned by City - Owned by City - | RT-4 | 24 NORTH LAWNDALE | Partially Verified - | 10/18/1979 - |
| 16-22-413-025-0000 | 1804 S PULASKI RD | Owned by City - | C1-2 | 24 NORTH LAWNDALE | Unverified - | 10/10/19/9 - |
| 16-22-200-022-0000 | 1247 S KOSTNER AVE | Owned by City - | RT-4 | 24 NORTH LAWNDALE | Partially Verified | 4/3/1984 - |
| 16-14-309-025-0000 | 3942 W POLK ST | Owned by City - | RT-4 | 24 WEST GARFIELD PARK | Unverified - | 4/3/1304 |
| 16-23-217-010-0000 | 1435 S TRUMBULL AVE | Owned by City - | RT-4 | 24 NORTH LAWNDALE | Partially Verified - | _ |
| 16-23-126-030-0000 | 1544 S RIDGEWAY AVE | Owned by City - | RT-4 | 24 NORTH LAWNDALE | Partially Verified | 4/2/1970 - |
| 16-23-305-002-0000 | 1605 S RIDGEWAY AVE | Owned by City - | B3-2 | 24 NORTH LAWNDALE | Unverified - | - |
| 16-23-222-016-0000 | 1547 S CENTRAL PARK AVE | Owned by City - | RT-4 | 24 NORTH LAWNDALE | Unverified - | - |
| 16-22-406-006-0000 | 4045 W 16TH ST | Owned by City - | B3-2 | 24 NORTH LAWNDALE | Partially Verified | 1/20/1977 - |
| 16-23-103-001-0000 | 3825 W ROOSEVELT RD | Owned by City - | B3-2 | 24 NORTH LAWNDALE | Partially Verified | 10/20/1972 - |
| 16-22-208-037-0000 | 4338 W 14TH ST | Owned by City - | RT-4 | 24 NORTH LAWNDALE | Partially Verified | 9/7/1989 - |
| 16-23-104-024-0000 | 1228 S LAWNDALE AVE | Owned by City - | RT-4 | 24 NORTH LAWNDALE | Unverified - | = |
| 16-14-303-020-0000 | 613 S INDEPENDENCE BLVD | Owned by City - | B3-3 | 24 EAST GARFIELD PARK | Unverified - | - |
| 16-13-316-023-0000 | 3115 W ARTHINGTON ST | Owned by City - | RT-4 | 24 EAST GARFIELD PARK | Partially Verified | 4/9/1975 - |
| 16-13-325-039-0000 | 3116 W ROOSEVELT RD | Owned by City - | B3-3 | 24 NORTH LAWNDALE | Partially Verified | 2/4/1980 - |
| 16-22-116-035-0000 | 1542 S KENNETH AVE | Owned by City - | RT-4 | 24 NORTH LAWNDALE | Unverified - | |
| 16-23-110-036-0000 | 1336 S INDEPENDENCE BLVD | Owned by City - | RT-4 | 24 NORTH LAWNDALE | Partially Verified | 9/1/1971 - |
| 16-13-312-033-0000 | 3128 W ARTHINGTON ST | Owned by City - | RT-4 | 24 EAST GARFIELD PARK | Partially Verified | 3/1/1973 - |
| 16-23-209-019-0000 | 1324 S HOMAN AVE | Owned by City - | RT-4 RT-4 | 24 NORTH LAWNDALE 24 NORTH LAWNDALE | Partially Verified - | 12/28/1979 - |
| 16-23-112-004-0000 16-15-404-031-0000 | 1309 S LAWNDALE AVE 704 S KEELER AVE | Owned by City - Owned by City - | RT-4 | 24 WEST GARFIELD PARK | Partially Verified Partially Verified | 3/1/1973 - |
| | | | RT-4 | 24 NORTH LAWNDALE | Unverified - | 3/1/15/3 - |
| | 1400 S KOMENSKY AVE | | 1111-4 | 24 NORTH LAWNDALL | | _ |
| 16-22-221-024-0000 16-23-216-014-0000 | 1400 S KOMENSKY AVE | Owned by City - | RT-4 | 24 NORTH LAWNDALE | Partially Verified - | - |
| 16-23-216-014-0000 | 1445 S ST LOUIS AVE | Owned by City - | RT-4 RT-4 | 24 NORTH LAWNDALE 24 WEST GARFIELD PARK | Partially Verified - Univerified - | - - |
| 16-23-216-014-0000 16-15-412-029-0000 | 1445 S ST LOUIS AVE 4031 W FIFTH AVE | Owned by City - Owned by City - | RT-4 RT-4 RM-5 | 24 WEST GARFIELD PARK | Unverified - | - - - |
| 16-23-216-014-0000 | 1445 S ST LOUIS AVE | Owned by City - Owned by City - Owned by City - | RT-4 | | Unverified - Unverified - | - - - - 9/13/1977 - |
| 16-23-216-014-0000 16-15-412-029-0000 16-14-318-028-0000 | 1445 S ST LOUIS AVE 4031 W FIFTH AVE 914 S INDEPENDENCE BLVD | Owned by City - Owned by City - | RT-4 RM-5 | 24 WEST GARFIELD PARK 24 WEST GARFIELD PARK | Unverified - | - - - - 9/13/1977 - |
| 16-23-216-014-0000 16-15-412-029-0000 16-14-318-028-0000 16-22-226-033-0000 | 1445 S ST LOUIS AVE 4031 W FIFTH AVE 914 S INDEPENDENCE BLVD 1532 S KEELER AVE | Owned by City - Owned by City - Owned by City - Owned by City - | RT-4 RM-5 RT-4 | 24 WEST GARFIELD PARK 24 WEST GARFIELD PARK 24 NORTH LAWNDALE | Unverified - Unverified - Partially Verified | - - - 9/13/1977 - - |
| 16-23-216-014-0000 16-15-412-029-0000 16-14-318-028-0000 16-22-226-033-0000 16-14-328-040-0000 | 1445 S ST LOUIS AVE 4031 W FIFTH AVE 914 S INDEPENDENCE BLVD 1532 S KEELER AVE 3714 W ROOSEVELT RD | Owned by City - | RT-4 RM-5 RT-4 C1-2 | 24 WEST GARFIELD PARK 24 WEST GARFIELD PARK 24 NORTH LAWNDALE 24 NORTH LAWNDALE | Unverified - Unverified - Partially Verified Unverified - | 9/13/1977 - - - 10/4/1984 - |
| 16-23-216-014-0000 16-15-412-029-0000 16-14-318-028-0000 16-22-226-033-0000 16-14-328-040-0000 16-23-217-011-0000 | 1445 S ST LOUIS AVE 4031 W FIFTH AVE 914 S INDEPENDENCE BLVD 1532 S KEELER AVE 3714 W ROOSEVELT RD 1437 S TRUMBULL AVE | Owned by City - | RT-4 RM-5 RT-4 C1-2 RT-4 | 24 WEST GARFIELD PARK 24 WEST GARFIELD PARK 24 NORTH LAWNDALE 24 NORTH LAWNDALE 24 NORTH LAWNDALE | Unverified - Unverified - Partially Verified Unverified - Partially Verified - | - |
| 16-23-216-014-0000 16-15-412-029-0000 16-13-418-028-0000 16-22-226-033-0000 16-14-328-040-0000 16-23-217-011-0000 16-23-102-001-0000 | 1445 S ST LOUIS AVE 4031 W FIFTH AVE 914 5 INDEPENDENCE BLVD 1532 S KEELER AVE 3714 W ROOSEVELT RD 1437 S TRUMBULL AVE 3859 W ROOSEVELT RD | Owned by City - | RT-4 RM-5 RT-4 C1-2 RT-4 B3-2 | 24 WEST GARFIELD PARK 24 WEST GARFIELD PARK 24 NORTH LAWNDALE 24 NORTH LAWNDALE 24 NORTH LAWNDALE 24 NORTH LAWNDALE | Unverified - Unverified - Partially Verified Unverified - Partially Verified - Partially Verified | - - 10/4/1984 - 8/22/1977 - |
| 16-23-216-014-0000 16-15-412-029-0000 16-13-418-028-0000 16-22-226-033-0000 16-14-328-040-0000 16-23-217-011-0000 16-23-102-001-0000 16-22-213-017-0000 16-22-213-017-0000 16-22-200-023-0000 | 1445 S ST LOUIS AVE 4031 W FIFTH AVE 914 S INDEPENDENCE BLVD 1532 S KEELER AVE 3714 W ROOSEVELT RD 1437 S TRUMBULL AVE 3859 W ROOSEVELT RD 1340 S KARLOV AVE 4025 W 16TH ST 1249 S KOSTNER AVE | Owned by City - | RT-4 RM-5 RT-4 C1-2 RT-4 B3-2 RT-4 B3-2 RT-4 | 24 WEST GARFIELD PARK 24 WEST GARFIELD PARK 24 NORTH LAWNDALE | Unverified - Unverified - Partially Verified Unverified - Partially Verified - Partially Verified Partially Verified Unverified - Partially Verified Partially Verified | - 10/4/1984 - 8/22/1977 - - 4/3/1984 - |
| 16-23-216-014-0000 16-15-412-029-0000 16-13-4318-028-0000 16-22-226-033-0000 16-14-328-040-0000 16-23-217-011-0000 16-23-102-001-0000 16-22-2407-001-0000 16-22-2000-023-0000 16-14-403-020-0000 | 1445 S ST LOUIS AVE 4031 W FIFTH AVE 914 S INDEPENDENCE BLVD 1532 S KEELER AVE 3714 W ROOSEVELT RD 1437 S TRUMBULL AVE 3859 W ROOSEVELT RD 1340 S KARLOV AVE 4025 W 16TH ST 1249 S KOSTNER AVE 3232 W FLOURNOY ST | Owned by City | RT-4 RM-5 RT-4 C1-2 RT-4 B3-2 RT-4 B3-2 RT-4 RT-4 | 24 WEST GARFIELD PARK 24 WEST GARFIELD PARK 24 NORTH LAWNDALE 24 FAST GARFIELD PARK | Unverified - Unverified - Partially Verified - Partially Verified - Partially Verified - Partially Verified Unverified - Partially Verified Unverified - Partially Verified Partially Verified | - - 10/4/1984 - 8/22/1977 - |
| 16-23-216-014-0000 16-15-412-029-0000 16-14-318-028-0000 16-22-226-033-0000 16-24-328-040-0000 16-23-217-011-0000 16-22-213-017-0000 16-22-213-017-0000 16-22-200-023-0000 16-14-403-020-0000 16-14-326-034-0000 | 1445 S ST LOUIS AVE 4031 W FIFTH AVE 914 SINDEPENDENCE BLVD 1532 S KEELER AVE 3714 W ROOSEVELT RD 1437 S TRUMBULL AVE 3859 W ROOSEVELT RD 1340 S KARLOV AVE 4025 W 16TH ST 1249 S KOSTNER AVE 3232 W FLOURNOY ST 3924 W ROOSEVELT RD | Owned by City - | RT-4 RM-5 RT-4 C1-2 RT-4 B3-2 RT-4 B3-2 RT-4 RT-4 C1-2 | 24 WEST GARFIELD PARK 24 WEST GARFIELD PARK 24 NORTH LAWNDALE 24 EAST GARFIELD PARK 26 NORTH LAWNDALE | Unverified - Unverified - Partially Verified - Unverified - Unverified - | - 10/4/1984 - 8/22/1977 - - 4/3/1984 - |
| 16-23-216-014-0000 16-15-412-029-0000 16-14-318-028-0000 16-22-226-033-0000 16-14-328-040-0000 16-23-107-011-0000 16-23-107-001-0000 16-22-213-017-0000 16-22-200-023-0000 16-14-403-020-00000 16-14-326-034-00000 16-14-326-037-00000 | 1445 S ST LOUIS AVE 4031 W FIFTH AVE 914 S INDEPENDENCE BLVD 1532 S KEELER AVE 3714 W ROOSEVELT RD 1437 S TRUMBULL AVE 3859 W ROOSEVELT RD 1340 S KARLOV AVE 4025 W 16TH ST 1249 S KOSTNER AVE 3232 W FLOURNOY ST 3924 W ROOSEVELT RD 3842 W LEXINGTON ST | Owned by City - | RT-4 RM-5 RT-4 C1-2 RT-4 B3-2 RT-4 B3-2 RT-4 C1-2 RT-4 | 24 WEST GARFIELD PARK 24 WEST GARFIELD PARK 24 NORTH LAWNDALE 24 EAST GARFIELD PARK 26 NORTH LAWNDALE 27 NORTH LAWNDALE 28 WEST GARFIELD PARK | Unverified - Unverified - Partially Verified Unverified - Partially Verified - Partially Verified Partially Verified Unverified - Partially Verified Unverified - Unverified - Unverified - Unverified - Unverified - | - 10/4/1984 - 8/22/1977 - - 4/3/1984 - |
| 16-23-216-014-0000 16-15-412-029-0000 16-14-318-028-0000 16-22-226-033-0000 16-14-328-040-0000 16-23-217-011-0000 16-22-213-017-0000 16-22-407-001-0000 16-22-000-023-0000 16-14-403-020-0000 16-14-326-034-0000 16-14-326-037-0000 16-23-214-032-0000 | 1445 S ST LOUIS AVE 4031 W FIFTH AVE 914 5 INDEPENDENCE BLVD 1532 S KEELER AVE 3714 W ROOSEVELT RD 1437 S TRUMBULL AVE 3859 W ROOSEVELT RD 1340 S KARLOV AVE 4025 W 16TH ST 1249 S KOSTNER AVE 3232 W FLOURNOY ST 3924 W ROOSEVELT RD 3842 W LEXINGTON ST 3555 W DOUGLAS BLVD | Owned by City | RT-4 RM-5 RT-4 C1-2 RT-4 B3-2 RT-4 B3-2 RT-4 RT-4 C1-2 RT-4 | 24 WEST GARFIELD PARK 24 WEST GARFIELD PARK 24 NORTH LAWNDALE 24 EAST GARFIELD PARK 24 NORTH LAWNDALE 24 WEST GARFIELD PARK 24 NORTH LAWNDALE | Unverified - Unverified - Partially Verified - Partially Verified - Partially Verified - Partially Verified Unverified - Partially Verified Unverified - Partially Verified Unverified - Unverified - Unverified - Unverified - Unverified - | 10/4/1984 - 8/22/1977 - 4/3/1984 - 11/9/1973 - |
| 16-23-216-014-0000 16-15-412-029-0000 16-14-318-028-0000 16-22-226-033-0000 16-24-328-040-0000 16-23-102-001-0000 16-22-217-011-0000 16-22-213-017-0000 16-22-200-023-0000 16-14-403-020-0000 16-14-366-037-0000 16-14-306-027-0000 16-23-214-032-0000 16-23-214-032-0000 16-23-214-032-0000 | 1445 S ST LOUIS AVE 4031 W FIFTH AVE 914 SINDEPENDENCE BLVD 1532 S KEELER AVE 3714 W ROOSEVELT RD 1437 S TRUMBULL AVE 3859 W ROOSEVELT RD 1340 S KARLOV AVE 4025 W 16TH ST 1249 S KOSTNER AVE 3232 W FLOURNOY ST 3924 W REXINGTON ST 3555 W DOUGLAS BLVD 1516 S KENNETH AVE | Owned by City - | RT-4 RM-5 RT-4 C1-2 RT-4 B3-2 RT-4 B3-2 RT-4 C1-2 RT-4 RT-4 | 24 WEST GARFIELD PARK 24 WEST GARFIELD PARK 24 NORTH LAWNDALE 24 WEST GARFIELD PARK 24 NORTH LAWNDALE 24 NORTH LAWNDALE 24 NORTH LAWNDALE 24 NORTH LAWNDALE 26 NORTH LAWNDALE 27 NORTH LAWNDALE 28 NORTH LAWNDALE | Unverified - Unverified - Partially Verified - Partially Verified - Partially Verified - Partially Verified - Unverified - Partially Verified - Partially Verified - Unverified - Unverified - Unverified - Unverified - Unverified - Partially Verified - Partially Verified - Partially Verified - Partially Verified - | - 10/4/1984 - 8/22/1977 - - 4/3/1984 - |
| 16-23-216-014-0000 16-15-412-029-0000 16-14-318-028-0000 16-22-226-033-0000 16-14-328-040-0000 16-23-107-011-0000 16-23-107-001-0000 16-22-213-017-0000 16-22-200-023-0000 16-14-403-020-0000 16-14-306-034-0000 16-14-306-027-0000 16-23-214-032-0000 16-23-214-032-0000 16-23-214-032-0000 16-23-214-032-0000 16-23-214-032-0000 16-23-400-064-0000 | 1445 S ST LOUIS AVE 4031 W FIFTH AVE 914 SINDEPENDENCE BLVD 1532 S KEELER AVE 3714 W ROOSEVELT RD 1437 S TRUMBULL AVE 3859 W ROOSEVELT RD 1340 S KARLOV AVE 4025 W 16TH ST 1249 S KOSTNER AVE 3232 W FLOURNOY ST 9324 W ROOSEVELT RD 3842 W LEXINGTON ST 3555 W DOUGLAS BLVD 1516 S KENNETH AVE 1654 S DRAKE AVE | Owned by City - | RT-4 RM-5 RT-4 C1-2 RT-4 B3-2 RT-4 B3-2 RT-4 C1-2 RT-4 RT-4 RT-4 | 24 WEST GARFIELD PARK 24 WEST GARFIELD PARK 24 NORTH LAWNDALE 24 EAST GARFIELD PARK 24 NORTH LAWNDALE 24 WEST GARFIELD PARK 24 NORTH LAWNDALE | Unverified - Unverified - Partially Verified - Unverified - Unverified - Partially Verified - Unverified - | 10/4/1984 - 8/22/1977 - 4/3/1984 - 11/9/1973 - |
| 16-23-216-014-0000 16-15-412-029-0000 16-14-318-028-0000 16-22-226-033-0000 16-14-328-040-0000 16-23-217-011-0000 16-22-213-017-0000 16-22-407-001-0000 16-22-00002 16-14-403-020-0000 16-14-326-034-0000 16-14-326-034-0000 16-22-210-0000 16-22-210-00000 16-22-210-00000 16-22-210-000000000000000000000000000000 | 1445 S ST LOUIS AVE 4031 W FIFTH AVE 914 SINDEPENDENCE BLVD 1532 S KEELER AVE 3714 W ROOSEVELT RD 1437 S TRUMBULL AVE 3859 W ROOSEVELT RD 1340 S KARLOV AVE 4025 W 16TH ST 1249 S KOSTNER AVE 3232 W FLOURNOY ST 3924 W ROOSEVELT RD 3842 W LEXINGTON ST 3555 W DOUGLAS BLVD 1516 S KENNETH AVE 1654 S DRAKE AVE 4312 W 14TH ST | Owned by City | RT-4 RM-5 RT-4 C1-2 RT-4 B3-2 RT-4 RT-4 C1-2 RT-4 RT-4 RT-4 RT-4 RT-4 | 24 WEST GARFIELD PARK 24 WEST GARFIELD PARK 24 NORTH LAWNDALE 24 EAST GARFIELD PARK 24 NORTH LAWNDALE 24 WEST GARFIELD PARK 24 NORTH LAWNDALE | Unverified - Unverified - Partially Verified - Partially Verified - Partially Verified - Partially Verified - Unverified - Partially Verified - Unverified - Unverified - Unverified - Unverified - Unverified - Partially Verified Unverified - Partially Verified Partially Verified Partially Verified Partially Verified | 10/4/1984 - 8/22/1977 - 4/3/1984 - 11/9/1973 - 9/19/1980 - 10/4/1976 - |
| 16-23-216-014-0000 16-15-412-029-0000 16-14-318-028-0000 16-22-226-033-0000 16-24-328-040-0000 16-23-102-001-0000 16-22-17-011-0000 16-22-107-00000 16-22-200-023-0000 16-14-403-020-0000 16-14-306-027-0000 16-13-308-027-0000 16-23-314-032-0000 16-23-314-032-0000 16-23-314-032-0000 16-23-314-032-0000 16-23-300-064-0000 16-23-300-064-0000 16-23-300-064-0000 16-23-300-0000 16-13-308-027-0000 | 1445 S ST LOUIS AVE 4031 W FIFTH AVE 914 SINDEPENDENCE BLVD 1532 S KEELER AVE 3714 W ROOSEVELT RD 1437 S TRUMBULL AVE 3859 W ROOSEVELT RD 1340 S KARLOV AVE 4025 W 16TH ST 1249 S KOSTNER AVE 3232 W FLOURNOY ST 3924 W ROOSEVELT RD 3842 W LEXINGTON ST 3555 W DOUGLAS BLVD 1516 S KENNETH AVE 1654 S DRAKE AVE 4312 W 14TH ST 43107 W LEXINGTON ST | Owned by City - | RT-4 RM-5 RT-4 C1-2 RT-4 B3-2 RT-4 B3-2 RT-4 C1-2 RT-4 RT-4 RT-4 RT-4 | 24 WEST GARFIELD PARK 24 WEST GARFIELD PARK 24 NORTH LAWNDALE 24 RORTH LAWNDALE 24 EAST GARFIELD PARK | Unverified - Unverified - Partially Verified - Unverified - Unverified - Unverified - Unverified - Partially Verified - | 10/4/1984 - 8/22/1977 - 4/3/1984 - 11/9/1973 - 9/19/1980 - 10/4/1976 - 1/28/1976 - |
| 16-23-216-014-0000 16-15-412-029-0000 16-14-318-028-0000 16-22-226-033-0000 16-14-328-040-0000 16-23-107-011-0000 16-23-107-001-0000 16-22-213-017-0000 16-22-200-023-0000 16-14-403-020-0000 16-14-306-027-0000 16-23-214-032-0000 16-22-209-032-0000 16-22-209-032-0000 16-23-308-027-0000 16-23-308-027-0000 16-23-308-027-0000 16-23-308-027-0000 16-23-308-027-0000 16-23-308-027-0000 16-23-308-027-0000 16-23-308-027-0000 16-23-308-027-0000 | 1445 S ST LOUIS AVE 4031 W FIFTH AVE 914 SINDEPENDENCE BLVD 1532 S KEELER AVE 3714 W ROOSEVELT RD 1437 S TRUMBULL AVE 3859 W ROOSEVELT RD 1340 S KARLOV AVE 4025 W 16TH ST 1249 S KOSTNER AVE 3232 W FLOURNOY ST 3924 W ROOSEVELT RD 3842 W LEXINGTON ST 3555 W DOUGLAS BLVD 1516 S KENNETH AVE 1654 S DRAKE AVE 4312 W 14TH ST 3107 W LEXINGTON ST 1816 S FULLASKI RD | Owned by City | RT-4 RM-5 RT-4 C1-2 RT-4 B3-2 RT-4 B3-2 RT-4 RT-4 RT-4 RT-4 RT-4 RT-4 RT-4 RT-4 | 24 WEST GARFIELD PARK 24 WEST GARFIELD PARK 24 NORTH LAWNDALE 24 EAST GARFIELD PARK 24 NORTH LAWNDALE 24 WEST GARFIELD PARK 24 NORTH LAWNDALE | Unverified - Unverified - Partially Verified - Unverified - Unverified - Unverified - Unverified - Partially Verified - | 10/4/1984 - 8/22/1977 - 4/3/1984 - 11/9/1973 - 9/19/1980 - 10/4/1976 - 1/28/1976 - 1/23/1975 - |
| 16-23-216-014-0000 16-15-412-029-0000 16-14-318-028-0000 16-22-226-033-0000 16-24-328-040-0000 16-23-102-001-0000 16-22-17-011-0000 16-22-107-00000 16-22-200-023-0000 16-14-403-020-0000 16-14-306-027-0000 16-13-308-027-0000 16-23-314-032-0000 16-23-314-032-0000 16-23-314-032-0000 16-23-314-032-0000 16-23-300-064-0000 16-23-300-064-0000 16-23-300-064-0000 16-23-300-0000 16-13-308-027-0000 | 1445 S ST LOUIS AVE 4031 W FIFTH AVE 914 SINDEPENDENCE BLVD 1532 S KEELER AVE 3714 W ROOSEVELT RD 1437 S TRUMBULL AVE 3859 W ROOSEVELT RD 1340 S KARLOV AVE 4025 W 16TH ST 1249 S KOSTNER AVE 3232 W FLOURNOY ST 3924 W ROOSEVELT RD 3842 W LEXINGTON ST 3555 W DOUGLAS BLVD 1516 S KENNETH AVE 1654 S DRAKE AVE 4312 W 14TH ST 43107 W LEXINGTON ST | Owned by City | RT-4 RM-5 RT-4 C1-2 RT-4 B3-2 RT-4 B3-2 RT-4 C1-2 RT-4 RT-4 RT-4 RT-4 | 24 WEST GARFIELD PARK 24 WEST GARFIELD PARK 24 NORTH LAWNDALE 24 RORTH LAWNDALE 24 EAST GARFIELD PARK | Unverified - Unverified - Partially Verified - Unverified - Unverified - Unverified - Unverified - Partially Verified - | 10/4/1984 - 8/22/1977 - 4/3/1984 - 11/9/1973 - 9/19/1980 - 10/4/1976 - 1/28/1975 - 1/28/1975 - 10/30/1980 - |
| 16-23-216-014-0000 16-15-412-029-0000 16-14-318-028-0000 16-22-226-033-0000 16-24-328-040-0000 16-23-102-001-0000 16-23-102-001-0000 16-22-213-017-00000 16-22-200-023-0000 16-14-403-020-0000 16-14-326-034-0000 16-14-326-034-0000 16-23-214-032-0000 16-23-214-032-0000 16-23-214-032-0000 16-23-214-032-0000 16-23-3400-064-0000 16-23-3400-064-0000 16-22-213-038-027-0000 16-23-310-032-0000 16-23-310-032-0000 16-23-3110-032-0000 16-23-2110-032-0000 | 1445 S ST LOUIS AVE 4031 W FIFTH AVE 914 SINDEPENDENCE BLVD 1532 S KEELER AVE 3714 W ROOSEVELT RD 1340 S KARLOV AVE 4025 W 16TH ST 1249 S KOSTNER AVE 3232 W FLOURNOY ST 3924 W ROOSEVELT RD 3859 W OOGSEVELT RD 1340 S KARLOV AVE 4025 W 16TH ST 1249 S KOSTNER AVE 3232 W FLOURNOY ST 3924 W ROOSEVELT RD 3842 W LEXINGTON ST 3555 W DOUGLAS BLVD 1516 S KENNETH AVE 1654 S DRAKE AVE 4312 W 14TH ST 3107 W LEXINGTON ST 1816 S PULASKI RD 1340 S INDEPENDENCE BLVD | Owned by City | RT-4 RM-5 RT-4 C1-2 RT-4 B3-2 RT-4 RT-4 C1-2 RT-4 RT-4 RT-4 RT-4 RT-4 RT-4 | 24 WEST GARFIELD PARK 24 WEST GARFIELD PARK 24 NORTH LAWNDALE 24 EAST GARFIELD PARK 24 NORTH LAWNDALE 24 WEST GARFIELD PARK 24 NORTH LAWNDALE | Unverified - Unverified - Partially Verified - Partially Verified - Partially Verified - Partially Verified - Unverified - Partially Verified - Unverified - Unverified - Unverified - Unverified - Unverified - Partially Verified - | 10/4/1984 - 8/22/1977 - 4/3/1984 - 11/9/1973 - 9/19/1980 - 10/4/1976 - 1/28/1976 - 1/23/1975 - |
| 16-23-216-014-0000 16-15-412-029-0000 16-14-318-028-0000 16-22-226-033-0000 16-14-328-040-0000 16-23-107-011-0000 16-23-102-001-0000 16-22-3103-0000 16-14-326-030000 16-14-326-030000 16-14-326-034-0000 16-14-326-034-0000 16-13-308-027-0000 16-23-116-024-0000 16-23-116-024-0000 16-23-116-024-0000 16-23-116-024-0000 16-23-116-024-0000 16-23-116-024-0000 16-23-116-024-0000 16-23-116-024-0000 16-23-116-024-0000 16-23-116-024-0000 16-23-116-024-0000 16-23-116-024-0000 16-23-116-024-0000 16-23-116-024-0000 | 1445 S ST LOUIS AVE 4031 W FIFTH AVE 914 SINDEPENDENCE BLVD 1532 S KEELER AVE 3714 W ROOSEVELT RD 1437 S TRUMBULL AVE 3859 W ROOSEVELT RD 1340 S KARLOV AVE 4025 W 16TH ST 1249 S KOSTNER AVE 3232 W FLOURNOY ST 3924 W ROOSEVELT RD 3842 W LEXINGTON ST 3555 W DOUGLAS BLVD 1516 S KENNETH AVE 4312 W 14TH ST 3107 W LEXINGTON ST 1816 S POLLASKI RD 1340 S INDEPENDENCE BLVD 1540 S INDEPENDENCE BLVD | Owned by City | RT-4 RM-5 RT-4 C1-2 RT-4 B3-2 RT-4 B3-2 RT-4 RT-4 RT-4 RT-4 RT-4 RT-4 RT-4 RT-4 | 24 WEST GARFIELD PARK 24 WEST GARFIELD PARK 24 NORTH LAWNDALE 24 EAST GARFIELD PARK 24 NORTH LAWNDALE 24 WEST GARFIELD PARK 24 NORTH LAWNDALE | Unverified - Unverified - Partially Verified - Unverified - Unverified - Unverified - Unverified - Partially Verified - | 10/4/1984 - 8/22/1977 - 4/3/1984 - 11/9/1973 - 9/19/1980 - 10/4/1976 - 1/28/1975 - 1/28/1975 - 10/30/1980 - |
| 16-23-216-014-0000 16-15-412-029-0000 16-14-318-028-0000 16-22-226-033-0000 16-14-328-040-0000 16-23-107-011-0000 16-23-107-001-0000 16-22-213-017-0000 16-22-200-023-0000 16-14-403-020-0000 16-14-306-027-0000 16-22-214-032-0000 16-22-214-032-0000 16-23-214-032-0000 16-23-214-032-0000 16-23-310-032-0000 16-23-310-032-0000 16-23-310-032-0000 16-23-310-032-0000 16-22-413-028-0000 16-22-216-03-0000 16-22-115-03-0000 16-23-110-032-0000 16-23-110-032-0000 16-23-110-032-0000 16-23-215-03-0000 | 1445 S ST LOUIS AVE 4031 W FIFTH AVE 914 SINDEPENDENCE BLVD 1532 S KEELER AVE 3714 W ROOSEVELT RD 1437 S TRUMBULL AVE 3859 W ROOSEVELT RD 1340 S KARLOV AVE 4025 W 16TH ST 1249 S KOSTNER AVE 3232 W FLOURNOY ST 3924 W ROOSEVELT RD 3842 W LEXINGTON ST 3555 W DOUGLAS BLVD 1516 S KENNETH AVE 1654 S DRAKE AVE 4312 W 14TH ST 3107 W LEXINGTON ST 1816 S PULASKIR RD 1340 S INDEPENDENCE BLVD 1510 S KEELER AVE 31510 Y LOUASKIR RD 1340 S INDEPENDENCE BLVD 1510 S KEELER AVE 3517 W DOUGLAS BLVD | Owned by City | RT-4 RM-5 RT-4 C1-2 RT-4 B3-2 RT-4 B3-2 RT-4 RT-4 RT-4 RT-4 RT-4 RT-4 RT-4 RT-4 | 24 WEST GARFIELD PARK 24 WEST GARFIELD PARK 24 NORTH LAWNDALE 24 FAST GARFIELD PARK 24 NORTH LAWNDALE 26 NORTH LAWNDALE 26 NORTH LAWNDALE 27 NORTH LAWNDALE 28 NORTH LAWNDALE 28 NORTH LAWNDALE | Unverified - Unverified - Partially Verified - Unverified - Unverified - Unverified - Partially Verified - Partified - Unverified - | 10/4/1984 - 8/22/1977 - 4/3/1984 - 11/9/1973 - 9/19/1980 - 10/4/1976 - 1/28/1976 - 1/23/1975 - 10/30/1980 - 11/15/1978 - |
| 16-23-216-014-0000 16-15-412-029-0000 16-14-318-028-0000 16-22-226-033-0000 16-14-328-040-0000 16-23-31-02-001-0000 16-23-3102-001-0000 16-22-213-017-0000 16-22-213-017-0000 16-14-403-020-0000 16-14-326-034-0000 16-14-326-034-0000 16-14-326-034-0000 16-23-214-04-030-0000 16-23-101-032-0000 16-23-101-032-0000 16-23-11-032-0000 16-23-11-032-0000 16-23-11-032-0000 16-23-215-003-0000 16-23-215-003-0000 16-23-215-003-0000 16-23-215-003-0000 16-23-215-003-0000 | 1445 S ST LOUIS AVE 4031 W FIFTH AVE 914 SINDEPENDENCE BLVD 1532 S KEELER AVE 3714 W ROOSEVELT RD 1437 S TRUMBULL AVE 3859 W ROOSEVELT RD 1340 S KARLOV AVE 4025 W 15TH ST 1249 S KOSTNER AVE 3232 W FLOURNOY ST 3924 W ROOSEVELT RD 3842 W LEXINGTON ST 3555 W DOUGLAS BLVD 1516 S KENNETH AVE 1654 S DRAKE AVE 4312 W 14TH ST 3107 W LEXINGTON ST 1816 S PULASKI RD 1340 S INDEPENDENCE BLVD 1510 S KEELER AVE 1510 S KEELER AVE 3517 W DOUGLAS BLVD 1332 S INDEPENDENCE BLVD 1332 S INDEPENDENCE BLVD 1332 S INDEPENDENCE BLVD | Owned by City | RT-4 RM-5 RT-4 C1-2 RT-4 B3-2 RT-4 B3-2 RT-4 RT-4 RT-4 RT-4 RT-4 RT-4 RT-4 RT-4 | 24 WEST GARFIELD PARK 24 WEST GARFIELD PARK 24 NORTH LAWNDALE 24 EAST GARFIELD PARK 24 NORTH LAWNDALE 24 WEST GARFIELD PARK 24 NORTH LAWNDALE | Unverified - Unverified - Partially Verified - Unverified - Unverified - Unverified - Unverified - Unverified - Partially Verified - | 10/4/1984 - 8/22/1977 - 4/3/1984 - 11/9/1973 - 9/19/1980 - 10/4/1976 - 1/28/1976 - 1/23/1975 - 10/30/1980 - 11/15/1978 - |
| 16-23-216-014-0000 16-15-412-029-0000 16-14-318-028-0000 16-12-318-028-0000 16-14-328-040-0000 16-23-217-011-0000 16-23-102-001-0000 16-22-213-017-00000 16-22-213-017-00000 16-14-430-30000 16-14-430-30000 16-14-326-034-0000 16-14-326-034-0000 16-23-214-0000 16-23-214-0000 16-23-214-0000 16-23-214-0000 16-23-215-00000 16-23-215-00000 16-23-215-00000 16-23-215-00000 16-23-215-00000000000000000000000000000000000 | 1445 S ST LOUIS AVE 4031 W FIFTH AVE 914 SINDEPENDENCE BLVD 1532 S KEELER AVE 3714 W ROOSEVELT RD 1437 S TRUMBULL AVE 3859 W ROOSEVELT RD 1340 S KARLOV AVE 4025 W 16TH ST 1249 S KOSTNER AVE 3232 W FLOURNOY ST 3924 W ROOSEVELT RD 3842 W LEXINGTON ST 3555 W DOUGLAS BLVD 1516 S KENNETH AVE 1654 S DRAKE AVE 4312 W 14TH ST 3107 W LEXINGTON ST 1816 S PULASKI RD 1405 S INDEPENDENCE BLVD 1510 S KEELER AVE 3517 W DOUGLAS BLVD 1532 S INDEPENDENCE BLVD 1532 S INDEPENDENCE BLVD 1432 S PULASKI RD | Owned by City | RT-4 RM-5 RT-4 C1-2 RT-4 B3-2 RT-4 B3-2 RT-4 RT-4 RT-4 RT-4 RT-4 RT-4 RT-4 RT-4 | 24 WEST GARFIELD PARK 24 WEST GARFIELD PARK 24 NORTH LAWNDALE 24 EAST GARFIELD PARK 24 NORTH LAWNDALE | Unverified - Unverified - Partially Verified - Unverified - Unverified - Unverified - Unverified - Unverified - Partially Verified - | 10/4/1984 - 8/22/1977 - 4/3/1984 - 11/9/1973 - 9/19/1980 - 10/4/1976 - 1/28/1976 - 1/23/1975 - 10/30/1980 - 11/15/1978 - |
| 16-23-216-014-0000 16-15-412-029-0000 16-14-318-028-0000 16-24-226-033-0000 16-14-328-040-0000 16-23-217-011-0000 16-23-102-001-0000 16-22-213-017-0000 16-22-200-023-0000 16-14-403-020-0000 16-14-306-027-0000 16-23-214-032-0000 16-23-214-032-0000 16-23-214-032-0000 16-23-214-032-0000 16-23-214-032-0000 16-23-215-032-0000 16-23-215-033-0000 16-23-215-033-0000 16-23-215-033-0000 16-23-215-033-0000 16-23-215-033-0000 16-23-215-033-0000 16-23-215-033-0000 16-23-215-033-0000 16-23-215-033-0000 16-23-215-033-0000 16-23-215-033-0000 16-23-215-033-0000 16-23-215-033-0000 16-23-215-033-0000 16-23-215-033-0000 16-23-215-033-0000 16-23-215-033-0000 | 1445 S ST LOUIS AVE 4031 W FIFTH AVE 914 SINDEPENDENCE BLVD 1532 S KEELER AVE 3714 W ROOSEVELT RD 1437 S TRUMBULL AVE 3859 W ROOSEVELT RD 1340 S KARLOV AVE 4025 W 16TH ST 1249 S KOSTNER AVE 3232 W FLOURNOY ST 3924 W ROOSEVELT RD 3842 W LEXINGTON ST 3555 W DOUGLAS BLVD 1516 S KENNETH AVE 4312 W 14TH ST 3107 W LEXINGTON ST 1816 S PULASKI RD 1340 S INDEPENDENCE BLVD 1510 S KEELER AVE 3317 W DOUGLAS BLVD 1332 S INDEPENDENCE BLVD 1332 S INDEPENDENCE BLVD 1332 S INDEPENDENCE BLVD 1332 S INDEPENDENCE BLVD 1335 S TRUMBULL AVE 1337 S KOMENSKY AVE 1409 S KENNETH AVE | Owned by City | RT-4 RM-5 RT-4 C1-2 RT-4 B3-2 RT-4 B3-2 RT-4 RT-4 RT-4 RT-4 RT-4 RT-4 RT-4 RT-4 | 24 WEST GARFIELD PARK 24 WEST GARFIELD PARK 24 NORTH LAWNDALE 24 EAST GARFIELD PARK 24 NORTH LAWNDALE 24 WEST GARFIELD PARK 24 NORTH LAWNDALE | Unverified - Unverified - Partially Verified - Unverified - Unverified - Unverified - Unverified - Partially Verified - | 10/4/1984 - 8/22/1977 - 4/3/1984 - 11/9/1973 - 9/19/1980 - 10/4/1976 - 1/28/1976 - 1/23/1975 - 10/30/1980 - 11/15/1978 - |
| 16-23-216-014-0000 16-13-412-029-0000 16-14-318-028-0000 16-22-226-033-0000 16-14-328-040-0000 16-23-102-001-0000 16-23-102-001-0000 16-22-213-017-0000 16-22-213-017-0000 16-22-200-023-0000 16-14-306-034-0000 16-14-306-034-0000 16-23-214-032-0000 16-23-214-032-0000 16-23-214-032-0000 16-23-214-032-0000 16-23-215-030000 16-23-110-032-0000 16-23-110-032-0000 16-23-110-032-0000 16-23-215-03-0000 16-23-215-03-0000 16-23-215-03-0000 16-23-215-03-0000 16-23-215-03-0000 16-23-215-03-0000 16-23-215-03-0000 16-23-215-03-0000 16-23-215-03-0000 16-23-215-03-0000 16-23-215-03-0000 16-23-215-03-0000 16-23-215-03-0000 16-23-215-03-0000 16-23-215-03-0000 | 1445 S ST LOUIS AVE 4031 W FIFTH AVE 914 SINDEPENDENCE BLVD 1532 S KEELER AVE 3714 W ROOSEVELT RD 1437 S TRUMBULL AVE 3859 W ROOSEVELT RD 1340 S KARLOV AVE 4025 W 16TH ST 1249 S KOSTNER AVE 3232 W FLOURNOY ST 3924 W ROOSEVELT RD 3842 W LEXINGTON ST 3555 W DOUGLAS BLVD 1516 S KENNETH AVE 1654 S DRAKE AVE 4312 W 14TH ST 3107 W LEXINGTON ST 1816 S PULASKI RD 1340 S INDEPENDENCE BLVD 1332 S TRUMBULL AVE 1337 S KOMENSKY AVE 1409 S KENNETH AVE 1409 S KENNETH AVE | Owned by City | RT-4 RM-5 RT-4 C1-2 RT-4 B3-2 RT-4 RT-4 RT-4 RT-4 RT-4 RT-4 RT-4 RT-4 | 24 WEST GARFIELD PARK 24 WEST GARFIELD PARK 24 NORTH LAWNDALE 24 EAST GARFIELD PARK 24 NORTH LAWNDALE | Unverified - Unverified - Partially Verified - Unverified - Unverified - Unverified - Partially Verified - | 10/4/1984 - 8/22/1977 - 4/3/1984 - 11/9/1973 - 9/19/1980 - 10/4/1976 - 1/28/1976 - 1/23/1975 - 10/30/1980 - 11/15/1978 - 9/1/1989 - |
| 16-23-216-014-0000 16-15-412-029-0000 16-14-318-028-0000 16-12-318-028-0000 16-14-328-040-0000 16-23-217-011-0000 16-23-102-001-0000 16-22-213-017-00000 16-22-213-017-00000 16-14-430-30000 16-14-430-30000 16-14-326-034-0000 16-14-326-034-0000 16-23-214-0000 16-23-214-0000 16-23-214-0000 16-23-215-00000 16-23-215-00000 16-23-215-00000 16-23-215-00000 16-23-215-00000 16-23-215-003-00000 16-23-215-003-00000 16-23-215-003-00000 16-23-215-003-00000 16-23-215-003-00000 16-23-215-003-00000 16-23-215-003-00000 16-23-215-003-00000 16-23-215-003-00000 16-23-215-003-00000 16-23-215-003-00000 16-23-215-003-00000 16-23-215-003-00000 16-23-215-003-00000 16-23-215-003-00000 16-23-215-003-00000 16-23-215-003-00000 16-23-215-003-000000 16-23-215-003-000000 | 1445 S ST LOUIS AVE 4031 W FIFTH AVE 914 SINDEPENDENCE BLVD 1532 S KEELER AVE 3714 W ROOSEVELT RD 1437 S TRUMBULL AVE 3859 W ROOSEVELT RD 1340 S KARLOV AVE 4025 W 16TH ST 1249 S KOSTNER AVE 3232 W FLOURNOY ST 3924 W ROOSEVELT RD 3842 W LEXINGTON ST 3555 W DOUGLAS BLVD 1516 S KENNETH AVE 1654 S DRAKE AVE 4312 W 14TH ST 3107 W LEXINGTON ST 1816 S PULASKI RD 1340 S INDEPENDENCE BLVD 1510 S KEELER AVE 3517 W DOUGLAS BLVD 1332 S INDEPENDENCE BLVD 1432 S PULASKI RD 1550 S TRUMBULL AVE 1337 S KOMENSKY AVE 1409 S KENNETH AVE 1409 S KENNETH AVE 1534 S KILBOURN AVE 1534 S KILBOURN AVE | Owned by City | RT-4 RM-5 RT-4 C1-2 RT-4 B3-2 RT-4 B3-2 RT-4 RT-4 RT-4 RT-4 RT-4 RT-4 RT-4 RT-4 | 24 WEST GARFIELD PARK 24 WEST GARFIELD PARK 24 NORTH LAWNDALE 24 EAST GARFIELD PARK 24 NORTH LAWNDALE | Unverified - Unverified - Partially Verified - Unverified - Unverified - Unverified - Unverified - Unverified - Partially Verified - Unverified - Partially Verified - Unverified - Partially Verified - | 10/4/1984 - 8/22/1977 - 4/3/1984 - 11/9/1973 - 9/19/1980 - 10/4/1976 - 1/28/1976 - 1/23/1975 - 10/30/1980 - 11/15/1978 - |
| 16-23-216-014-0000 16-15-412-029-0000 16-14-318-028-0000 16-24-226-033-0000 16-14-328-040-0000 16-23-217-011-0000 16-23-102-001-0000 16-22-213-017-0000 16-22-200-023-0000 16-14-403-020-0000 16-14-36-034-0000 16-14-36-034-0000 16-23-214-032-0000 16-23-214-032-0000 16-23-214-032-0000 16-23-214-032-0000 16-23-214-032-0000 16-23-116-024-0000 16-23-15-030-0000 16-23-215-033-0000 16-23-215-033-0000 16-23-215-033-0000 16-23-215-030-0000 16-22-215-030-0000 16-22-215-030-0000 16-22-215-030-0000 16-22-215-030-0000 16-22-215-030-0000 16-22-215-030-0000 16-22-215-030-0000 16-22-215-030-0000 16-22-215-030-0000 16-22-215-030-0000 16-22-215-030-0000 16-22-215-030-0000 16-22-215-030-0000 16-22-215-030-0000 16-22-215-030-0000 16-22-215-030-0000 16-22-215-030-0000 16-22-2110-030-0000 | 1445 S ST LOUIS AVE 4031 W FIFTH AVE 914 SINDEPENDENCE BLVD 1532 S KEELER AVE 3714 W ROOSEVELT RD 1437 S TRUMBULL AVE 3859 W ROOSEVELT RD 1340 S KARLOV AVE 4025 W 16TH ST 1249 S KOSTNER AVE 3232 W FLOURNOY ST 3924 W ROOSEVELT RD 3842 W FLOURNOY ST 3924 W ROOSEVELT RD 3842 W LEXINGTON ST 3555 W DOUGLAS BLVD 1516 S KENNETH AVE 1654 S DRAKE AVE 4312 W 14TH ST 13107 W LEXINGTON ST 1816 S PULASKI RD 1340 S INDEPENDENCE BLVD 1510 S KEELER AVE 3517 W DOUGLAS BLVD 1332 S INDEPENDENCE BLVD 1332 S INDEPENDENCE BLVD 1432 S PULASKI RD 1550 S TRUMBULL AVE 1337 S KOMENSKY AVE 1409 S KENNETH AVE 1534 S KILBOURN AVE 1346 S KEELER AVE 1546 S KEELER AVE 1546 S KENNETH AVE 1548 S KEILER AVE 1548 S KEILER AVE 1548 S KEILER AVE 1549 S KENNETH AVE 1548 S KEILER AVE 1546 S KEELER AVE 1540 S KEELER AVE | Owned by City | RT-4 RM-5 RT-4 C1-2 RT-4 B3-2 RT-4 RT-4 RT-4 RT-4 RT-4 RT-4 RT-4 RT-4 | 24 WEST GARFIELD PARK 24 WEST GARFIELD PARK 24 NORTH LAWNDALE 25 NORTH LAWNDALE 26 NORTH LAWNDALE 27 NORTH LAWNDALE 28 NORTH LAWNDALE 28 NORTH LAWNDALE 29 NORTH LAWNDALE 20 NORTH LAWNDALE 24 NORTH LAWNDALE 25 NORTH LAWNDALE 26 NORTH LAWNDALE 27 NORTH LAWNDALE 28 NORTH LAWNDALE 29 NORTH LAWNDALE 20 NORTH LAWNDALE 21 NORTH LAWNDALE 21 NORTH LAWNDALE 22 NORTH LAWNDALE 24 NORTH LAWNDALE 25 NORTH LAWNDALE 26 NORTH LAWNDALE 27 NORTH LAWNDALE 27 NORTH LAWNDALE 27 NORTH LAWNDALE 28 NORTH LAWNDALE 29 NORTH LAWNDALE 20 NORTH LAWNDALE 20 NORTH LAWNDALE 20 NORTH LAWNDALE 20 NORTH LAWNDALE 21 NORTH LAWNDALE 24 NORTH LAWNDALE 25 NORTH LAWNDALE 26 NORTH LAWNDALE 27 NORTH LAWNDALE 27 NORTH LAWNDALE 27 NORTH LAWNDALE 27 NORTH LAWNDALE 28 NORTH LAWNDALE 27 N | Unverified - Unverified - Partially Verified - Unverified - Unverified - Unverified - Partially Verified - Unverified - Partially Verified - Unverified - Partially Verified - Unverified - Partially Verified - Unverified - Partially Verified - | 10/4/1984 - 8/22/1977 - 4/3/1984 - 11/9/1973 - 9/19/1980 - 10/4/1976 - 1/28/1976 - 1/23/1975 - 10/30/1980 - 11/15/1978 - 9/1/1989 - |
| 16-23-216-014-0000 16-15-412-029-0000 16-14-318-028-0000 16-22-226-033-0000 16-14-328-040-0000 16-23-102-001-0000 16-23-102-001-0000 16-22-3103-0000 16-22-407-001-0000 16-22-200-023-0000 16-14-303-020-0000 16-14-326-034-0000 16-14-326-034-0000 16-23-101-0000 16-23-101-0000 16-23-101-0000 16-23-101-0000 16-23-101-00000 16-23-101-0000 16-23-101-0000 16-23-101-0000 16-23-110-0000 16-23-110-0000 16-23-110-0000 16-23-110-0000 16-23-110-0000 16-23-110-0000 16-23-110-0000 16-23-110-0000 16-23-110-0000 16-23-110-0000 16-23-110-0000 16-23-110-0000 16-23-110-0000 16-23-110-00000 16-23-110-0000 16-23-110-00000 16-23-110-00000 16-23-110-00000 16-23-110-00000 16-23-110-00000 16-23-110-00000 16-23-110-000000 16-23-110-000000 16-23-110-000000 16-23-110-00000000000000000000000000000000 | 1445 S ST LOUIS AVE 4031 W FIFTH AVE 914 SINDEPENDENCE BLVD 1532 S KEELER AVE 3714 W ROOSEVELT RD 1437 S TRUMBULL AVE 3859 W ROOSEVELT RD 1340 S KARLOV AVE 4025 W 16TH ST 1249 S KOSTNER AVE 3232 W FLOURNOY ST 3924 W ROOSEVELT RD 3842 W LEXINGTON ST 3555 W DOUGLAS BLVD 1516 S KENNETH AVE 1654 S DRAKE AVE 4312 W 14TH ST 3107 W LEXINGTON ST 1816 S PULASKI RD 1340 S INDEPENDENCE BLVD 1530 S KEELER AVE 3517 W DOUGLAS BLVD 1332 S INDEPENDENCE BLVD 1332 S INDEPENDENCE BLVD 1332 S INDEPENDENCE BLVD 1333 S INDEPENDENCE BLVD 1335 S TRUMBULL AVE 1337 S KOMENSKY AVE 1409 S KENNETH AVE 1534 S KILBOURN AVE 1346 S KEELER AVE 1360 S KEELER AVE | Owned by City | RT-4 RM-5 RT-4 C1-2 RT-4 B3-2 RT-4 RT-4 RT-4 RT-4 RT-4 RT-4 RT-4 RT-4 | 24 WEST GARFIELD PARK 24 WEST GARFIELD PARK 24 NORTH LAWNDALE 25 NORTH LAWNDALE 26 NORTH LAWNDALE 27 NORTH LAWNDALE 28 NORTH LAWNDALE 28 NORTH LAWNDALE 29 NORTH LAWNDALE 24 NORTH LAWNDALE 24 NORTH LAWNDALE 25 NORTH LAWNDALE 26 NORTH LAWNDALE 27 NORTH LAWNDALE 28 NORTH LAWNDALE 28 NORTH LAWNDALE 29 NORTH LAWNDALE 24 NORTH LAWNDALE | Unverified - Unverified - Partially Verified - Unverified - Unverified - Unverified - Partially Verified - Unverified - Partially Verified - Unverified - Partially Verified - Unverified - Unverified - Partially Verified - Unverified - Partially Verified - Partially Verified - Unverified - Unverified - Unverified - Partially Verified - Partially Verified - Unverified - Unverified - Partially Verified - Partially Verified - Partially Verified - Unverified - | 10/4/1984 - 8/22/1977 - 4/3/1984 - 11/9/1973 - 9/19/1980 - 10/4/1976 - 1/28/1976 - 1/23/1975 - 10/30/1980 - 11/15/1978 - 9/1/1989 - |
| 16-23-216-014-0000 16-15-412-029-0000 16-14-318-028-0000 16-12-318-028-0000 16-14-328-040-0000 16-23-217-011-0000 16-23-102-001-0000 16-22-213-017-00000 16-22-213-017-00000 16-14-326-00000 16-14-326-00000 16-14-326-00000 16-13-308-027-0000 16-23-114-032-0000 16-23-114-032-0000 16-23-114-032-0000 16-23-116-024-0000 16-23-116-024-0000 16-23-116-024-0000 16-23-116-024-0000 16-23-116-024-0000 16-23-116-024-0000 16-23-116-024-0000 16-23-116-024-0000 16-23-116-032-0000 16-23-116-032-0000 16-23-116-030-0000 16-23-116-030-0000 16-23-116-030-0000 16-23-116-030-0000 16-23-116-030-0000 16-23-116-030-0000 16-23-116-030-0000 16-23-116-030-0000 16-23-116-030-0000 16-23-116-030-0000 16-23-116-030-0000 16-23-112-000000 16-23-112-000000 16-23-112-000000 16-23-112-0000000 16-23-112-00000000000000000000000000000000 | 1445 S ST LOUIS AVE 4031 W FIFTH AVE 914 SINDEPENDENCE BLVD 1532 S KEELER AVE 3714 W ROOSEVELT RD 1437 S TRUMBULL AVE 3859 W ROOSEVELT RD 1340 S KARLOV AVE 4025 W 16TH ST 1249 S KOSTNER AVE 3232 W FLOURNOY ST 3924 W ROOSEVELT RD 3842 W LEXINGTON ST 3555 W DOUGLAS BLVD 1516 S KENNETH AVE 1654 S DRAKE AVE 4312 W 14TH ST 3107 W LEXINGTON ST 1816 S PULASKI RD 1340 S INDEPENDENCE BLVD 1510 S KEELER AVE 3517 W DOUGLAS BLVD 1332 S INDEPENDENCE BLVD 1432 S PULASKI RD 1550 S TRUMBULL AVE 1337 S KOMENSKY AVE 1409 S KENNETH AVE 1534 S KILBOURN AVE 1346 S KEELER AVE 4008 W TAYLOR ST 1303 S LAWNDALE AVE | Owned by City | RT-4 RM-5 RT-4 C1-2 RT-4 B3-2 RT-4 B3-2 RT-4 RT-4 RT-4 RT-4 RT-4 RT-4 RT-4 RT-4 | 24 WEST GARFIELD PARK 24 WEST GARFIELD PARK 24 NORTH LAWNDALE 24 EAST GARFIELD PARK 24 NORTH LAWNDALE | Unverified - Unverified - Partially Verified - Unverified - Unverified - Unverified - Unverified - Partially Verified - Unverified - Partially Verified - Unverified - Partially Verified - Partially Verified - Partially Verified - Partially Verified - Unverified - | 10/4/1984 - 8/22/1977 - 4/3/1984 - 11/9/1973 - 10/4/1976 - 1/28/1976 - 1/28/1975 - 10/30/1980 - 11/15/1978 - 9/1/1989 - |
| 16-23-216-014-0000 16-15-412-029-0000 16-14-318-028-0000 16-24-226-033-0000 16-14-328-040-0000 16-23-217-011-0000 16-23-102-001-0000 16-22-213-017-0000 16-22-200-023-0000 16-14-403-020-0000 16-14-36-034-0000 16-14-36-034-0000 16-23-214-032-00000 16-23-214-032-00000 16-23-214-032-00000 16-23-214-032-00000 16-23-116-024-00000 16-23-110-032-00000 16-23-110-032-00000 16-23-215-033-00000 16-23-215-033-00000 16-23-215-033-00000 16-23-215-033-00000 16-23-215-033-00000 16-23-215-033-00000 16-23-215-033-00000 16-23-215-033-00000 16-23-215-033-00000 16-23-215-033-00000 16-23-215-033-00000 16-23-215-033-00000 16-23-215-033-00000 16-23-215-033-00000 16-23-215-033-00000 16-23-215-033-00000 16-23-215-033-00000 16-23-215-033-00000 16-23-215-033-00000 16-23-211-033-0000000000000000000000000000 | 1445 S ST LOUIS AVE 4031 W FIFTH AVE 914 SINDEPENDENCE BLVD 1532 S KEELER AVE 3714 W ROOSEVELT RD 1437 S TRUMBULL AVE 3859 W ROOSEVELT RD 1340 S KARLOV AVE 4025 W 16TH ST 1249 S KOSTNER AVE 3232 W FLOURNOY ST 3924 W ROOSEVELT RD 3842 W LEXINGTON ST 3555 W DOUGLAS BLVD 1516 S KENNETH AVE 1654 S DRAKE AVE 4312 W 14TH ST 3107 W LEXINGTON ST 1816 S PULASKI RD 1340 S INDEPENDENCE BLVD 1510 S KEELER AVE 3517 W DOUGLAS BLVD 1332 S INDEPENDENCE BLVD 1332 S INDEPENDENCE BLVD 1332 S INDEPENDENCE BLVD 1435 S PULASKI RD 1550 S TRUMBULL AVE 1337 S KOMENSKY AVE 1409 S KENNETH AVE 1534 S KILBOURN AVE 1346 S KEELER AVE 3160 S TRUMBULL AVE 1534 S KILBOURN AVE 1346 S KEELER AVE 3160 S TRUMBULL AVE 1536 S KEELER AVE 317 S KOMENSKY AVE 1409 S KENNETH AVE 1534 S KILBOURN AVE 1346 S KEELER AVE 4008 W TAYLOR ST 1303 S LAWNDALE AVE 4533 W ROOSEVELT RD | Owned by City | RT-4 RM-5 RT-4 C1-2 RT-4 B3-2 RT-4 B3-2 RT-4 RT-4 RT-4 RT-4 RT-4 RT-4 RT-4 RT-4 | 24 WEST GARFIELD PARK 24 WEST GARFIELD PARK 24 NORTH LAWNDALE | Unverified - Unverified - Partially Verified - Unverified - Unverified - Unverified - Unverified - Partially Verified - Unverified - Partially Verified - Unverified - Unverified - Unverified - Unverified - Partially Verified - Unverified - Partially Verified - Unverified - Unverified - Partially Verified - Unverified - Unverified - Unverified - Partially Verified - | 10/4/1984 - 8/22/1977 - 4/3/1984 - 11/9/1973 - 9/19/1980 - 10/4/1976 - 1/28/1976 - 1/23/1975 - 10/30/1980 - 11/15/1978 - 9/1/1989 - |
| 16-23-216-014-0000 16-15-412-029-0000 16-14-318-028-0000 16-22-226-033-0000 16-14-328-040-0000 16-23-102-001-0000 16-23-102-001-0000 16-22-3103-0000 16-22-200-023-0000 16-14-326-034-0000 16-14-403-020-0000 16-14-326-034-0000 16-13-308-027-0000 16-23-110-020-0000 16-23-110-020-0000 16-23-110-020-0000 16-23-110-032-0000 16-23-110-032-0000 16-23-110-032-0000 16-23-110-032-0000 16-23-110-032-0000 16-23-110-032-0000 16-23-110-032-0000 16-23-110-030-0000 16-23-110-030-0000 16-23-110-030-0000 16-23-111-032-0000 16-23-111-032-0000 16-23-111-032-0000 16-23-111-032-0000 16-23-111-032-0000 16-23-111-032-0000 16-23-111-032-0000 16-23-111-032-0000 16-23-111-032-0000 16-23-111-032-0000 16-23-112-002-0000 16-23-112-002-0000 16-23-112-002-0000 16-23-112-002-0000 16-23-112-002-0000 16-23-112-002-0000 16-23-112-002-0000 16-23-112-002-0000 16-23-112-002-0000 | 1445 S ST LOUIS AVE 4031 W FIFTH AVE 914 SINDEPENDENCE BLVD 1532 S KEELER AVE 3714 W ROOSEVELT RD 1437 S TRUMBULL AVE 3859 W ROOSEVELT RD 1340 S KARLOV AVE 4025 W 16TH ST 1249 S KOSTNER AVE 2322 W FLOURNOY ST 3924 W ROOSEVELT RD 3842 W LEXINGTON ST 3555 W DOUGLAS BLVD 1516 S KENNETH AVE 1654 S DRAKE AVE 4312 W 14TH ST 3107 W LEXINGTON ST 1816 S PULASKI RD 1340 S INDEPENDENCE BLVD 1510 S KEELER AVE 1517 W DOUGLAS BLVD 1332 S INDEPENDENCE BLVD 1332 S INDEPENDENCE BLVD 1432 S PULASKI RD 1332 S INDEPENDENCE BLVD 1432 S PULASKI RD 1433 S KOMENSKY AVE 1409 S KENNETH AVE 1337 S KOMENSKY AVE 1409 S KENNETH AVE 1334 S KLIBOURN AVE 1346 S KEELER AVE 4008 W TAYLOR ST 1303 S LAWNDALE AVE 1507 S LAWNDALE AVE | Owned by City | RT-4 RM-5 RT-4 C1-2 RT-4 B3-2 RT-4 RT-4 RT-4 RT-4 RT-4 RT-4 RT-4 RT-4 | 24 WEST GARFIELD PARK 24 WEST GARFIELD PARK 24 NORTH LAWNDALE 24 EAST GARFIELD PARK 24 NORTH LAWNDALE 25 NORTH LAWNDALE 26 NORTH LAWNDALE 27 NORTH LAWNDALE 28 NORTH LAWNDALE | Unverified - Unverified - Partially Verified - Unverified - Unverified - Unverified - Partially Verified - Unverified - Partially Verified - | 10/4/1984 - 8/22/1977 - 4/3/1984 - 11/9/1973 - 9/19/1980 - 10/4/1976 - 1/28/1976 - 1/23/1975 - 10/30/1980 - 11/15/1978 - 9/1/1989 - 12/23/1987 - |
| 16-23-216-014-0000 16-15-412-029-0000 16-14-318-028-0000 16-12-318-028-0000 16-14-328-040-0000 16-22-226-033-0000 16-23-102-001-0000 16-22-110-010-0000 16-22-13-017-00000 16-22-200-023-0000 16-14-36-034-0000 16-14-36-034-0000 16-14-36-034-0000 16-14-36-034-0000 16-23-114-032-0000 16-23-110-032-0000 16-23-10-0000 16-23-10-0000 16-23-10-0000 16-23-110-032-0000 16-23-215-032-0000 16-23-215-032-0000 16-23-215-032-0000 16-23-110-032-0000 16-23-110-032-0000 16-23-110-032-0000 16-23-110-032-0000 16-23-110-032-0000 16-23-112-003-0000 16-23-112-003-0000 16-23-112-003-0000 16-23-112-003-0000 16-23-112-003-0000 16-23-112-003-0000 16-23-112-003-0000 16-23-112-003-0000 16-23-112-003-0000 16-23-112-003-0000 16-23-112-003-0000 16-23-112-003-0000 16-23-112-003-0000 16-23-112-003-0000 16-23-112-003-0000 16-23-112-003-0000 16-23-112-003-0000 16-23-112-003-0000 16-23-115-003-0000 16-23-115-003-0000 16-23-115-005-0000 | 1445 S ST LOUIS AVE 4031 W FIFTH AVE 914 SINDEPENDENCE BLVD 1532 S KEELER AVE 3714 W ROOSEVELT RD 1437 S TRUMBULL AVE 3859 W ROOSEVELT RD 1340 S KARLOV AVE 4025 W 16TH ST 1249 S KOSTNER AVE 3232 W FLOURNOY ST 3924 W ROOSEVELT RD 3842 W LEXINGTON ST 3555 W DOUGLAS BLVD 1516 S KENNETH AVE 1654 S DRAKE AVE 4312 W 14TH ST 3107 W LEXINGTON ST 1816 S PULASKI RD 1340 S INDEPENDENCE BLVD 1510 S KEELER AVE 3517 W DOUGLAS BLVD 1332 S INDEPENDENCE BLVD 1432 S PULASKI RD 1550 S TRUMBULL AVE 1337 S KOMENSKY AVE 1409 S KENNETH AVE 1534 S KILBOURN AVE 1534 S KILBOURN AVE 1346 S KEELER AVE 4008 W TAYLOR ST 1303 S LAWNDALE AVE 4353 W ROOSEVELT RD 1437 S DRAKE AVE | Owned by City | RT-4 RM-5 RT-4 C1-2 RT-4 B3-2 RT-4 B3-2 RT-4 RT-4 RT-4 RT-4 RT-4 RT-4 RT-4 RT-4 | 24 WEST GARFIELD PARK 24 WEST GARFIELD PARK 24 NORTH LAWNDALE 26 EAST GARFIELD PARK 27 NORTH LAWNDALE 28 WEST GARFIELD PARK 29 NORTH LAWNDALE 29 NORTH LAWNDALE 20 NORTH LAWNDALE 21 NORTH LAWNDALE 24 NORTH LAWNDALE 24 NORTH LAWNDALE 24 NORTH LAWNDALE 25 NORTH LAWNDALE 26 NORTH LAWNDALE 27 NORTH LAWNDALE 28 NORTH LAWNDALE 29 NORTH LAWNDALE 20 NORTH LAWNDALE 21 NORTH LAWNDALE 24 NORTH LAWNDALE 24 NORTH LAWNDALE 25 NORTH LAWNDALE 26 NORTH LAWNDALE 27 NORTH LAWNDALE 28 NORTH LAWNDALE 29 NORTH LAWNDALE 24 NORTH LAWNDALE 24 NORTH LAWNDALE 25 NORTH LAWNDALE 26 NORTH LAWNDALE 27 NORTH LAWNDALE 28 NORTH LAWNDALE 29 NORTH LAWNDALE 24 NORTH LAWNDALE 24 NORTH LAWNDALE 25 NORTH LAWNDALE 26 NORTH LAWNDALE 27 NORTH LAWNDALE 28 NORTH LAWNDALE 29 NORTH LAWNDALE 24 NORTH LAWNDALE 24 NORTH LAWNDALE 25 NORTH LAWNDALE 26 NORTH LAWNDALE 27 NORTH LAWNDALE 27 NORTH LAWNDALE 28 NORTH LAWNDALE 29 NORTH LAWNDALE 20 NORTH LAWNDALE 21 NORTH LAWNDALE 24 NORTH LAWNDALE 25 NORTH LAWNDALE 26 NORTH LAWNDALE 27 NORTH LAWNDALE 27 NORTH LAWNDALE 28 NORTH LAWNDALE 29 NORTH LAWNDALE 20 NORTH LAWNDALE 20 NORTH LAWNDALE | Unverified - Unverified - Partially Verified - Unverified - Unverified - Unverified - Partially Verified - Unverified - Partially Verified - Unverified - Partially Verified - Partially Verified - Unverified - Partially Verified - Unverified - Unverified - Unverified - Unverified - Unverified - Unverified - Partially Verified - | 10/4/1984 - 8/22/1977 - 4/3/1984 - 11/9/1973 - 10/4/1976 - 1/28/1976 - 1/28/1975 - 10/30/1980 - 11/15/1978 - 9/1/1989 - |
| 16-23-216-014-0000 16-15-412-029-0000 16-14-318-028-0000 16-24-226-033-0000 16-24-328-040-0000 16-23-217-011-0000 16-23-102-001-0000 16-22-213-017-0000 16-22-200-023-0000 16-14-403-020-0000 16-14-306-027-0000 16-14-306-027-0000 16-23-214-032-0000 16-23-214-032-0000 16-23-214-032-0000 16-23-214-032-0000 16-23-116-024-0000 16-23-110-032-0000 16-23-110-032-0000 16-23-110-032-0000 16-23-215-033-0000 16-23-215-033-0000 16-23-215-033-0000 16-23-215-033-0000 16-23-110-032-0000 16-23-110-032-0000 16-23-112-002-0000 16-23-112-002-0000 16-23-112-002-0000 16-23-112-002-0000 16-23-112-002-0000 16-23-112-002-0000 16-23-112-002-0000 16-23-112-002-0000 16-23-112-002-0000 16-23-112-002-0000 16-23-112-002-0000 16-23-112-002-0000 16-23-112-002-0000 16-23-112-002-0000 16-23-215-015-0000 16-23-215-015-0000 16-23-215-015-0000 16-23-215-015-0000 16-23-215-015-0000 16-23-2400-040-0000 16-23-400-025-0000 | 1445 S ST LOUIS AVE 4031 W FIFTH AVE 914 SINDEPENDENCE BLVD 1532 S KEELER AVE 3714 W ROOSEVELT RD 1340 S KARLOV AVE 4025 W 16TH ST 1249 S KOSTNER AVE 3232 W FLOURNOY ST 3924 W ROOSEVELT RD 3842 W LEXINGTON ST 3924 W ROOSEVELT RD 3842 W LEXINGTON ST 3555 W DOUGLAS BLVD 1516 S KENNETH AVE 1654 S DRAKE AVE 4312 W 14TH ST 3107 W LEXINGTON ST 1816 S PULASKI RD 1340 S INDEPENDENCE BLVD 1510 S KEELER AVE 3517 W DOUGLAS BLVD 1332 S INDEPENDENCE BLVD 1332 S INDEPENDENCE BLVD 1332 S INDEPENDENCE BLVD 1335 S TRUMBULL AVE 1337 S KOMENSKY AVE 1409 S KENNETH AVE 1534 S KILBOURN AVE 1346 S KEELER AVE 4008 W TAYLOR ST 1303 S LAWNDALE AVE 4353 W ROOSEVELT RD 1437 S DRAKE AVE 4353 W ROOSEVELT RD 1437 S DRAKE AVE 4353 W ROOSEVELT RD 1437 S DRAKE AVE 4041 W 16TH ST 1610 S TRUMUBULL AVE | Owned by City | RT-4 RM-5 RT-4 C1-2 RT-4 B3-2 RT-4 RT-4 RT-4 RT-4 RT-4 RT-4 RT-4 RT-4 | 24 WEST GARFIELD PARK 24 WEST GARFIELD PARK 24 NORTH LAWNDALE | Unverified - Unverified - Partially Verified - Unverified - Unverified - Unverified - Unverified - Partially Verified - Unverified - Partially Verified - | 10/4/1984 - 8/22/1977 - 4/3/1984 - 11/9/1973 - 9/19/1980 - 10/4/1976 - 1/28/1976 - 1/23/1975 - 10/30/1980 - 11/15/1978 - 9/1/1989 - 12/23/1987 - |
| 16-23-216-014-0000 16-15-412-029-0000 16-14-318-028-0000 16-24-318-028-0000 16-24-328-040-0000 16-23-102-001-0000 16-23-102-001-0000 16-22-13-107-0000 16-22-200-023-0000 16-14-326-034-0000 16-14-430-0000 16-14-436-027-0000 16-23-101-0000 16-23-101-0000 16-23-101-0000 16-23-101-0000 16-23-101-0000 16-23-101-0000 16-23-101-0000 16-23-101-0000 16-23-101-0000 16-23-101-0000 16-23-101-0000 16-23-11-0000 16-23-11-0000 16-23-11-0000 16-23-11-0000 16-23-11-0000 16-23-11-0000 16-23-11-0000 16-23-11-0000 16-23-11-0000 16-23-11-00000 16-23-11-00000 16-23-11-00000 16-23-11-0000000 16-23-11-000000 16-23-11-0000000 16-23-11-0000000 16-23-11-000000000000000000000000000000000 | 1445 S ST LOUIS AVE 4031 W FIFTH AVE 914 SINDEPENDENCE BLVD 1532 S KEELER AVE 3714 W ROOSEVELT RD 1437 S TRUMBULL AVE 3859 W ROOSEVELT RD 1340 S KARLOV AVE 4025 W 15TH ST 1249 S KOSTNER AVE 3232 W FLOURNOY ST 3924 W ROOSEVELT RD 3842 W LEXINGTON ST 3555 W DOUGLAS BLVD 1516 S KENNETH AVE 1654 S DRAKE AVE 4312 W 14TH ST 3107 W LEXINGTON ST 1816 S PULASKI RD 1340 S INDEPENDENCE BLVD 1510 S KEELER AVE 3137 S KOMENSKY AVE 1439 S PULASKI RD 1332 S INDEPENDENCE BLVD 1433 S PULASKI RD 1433 S INDEPENDENCE BLVD 1433 S PULASKI RD 1433 S INDEPENDENCE BLVD 1433 S PULASKI RD 1433 S NOBERNEY AVE 1409 S KENNETH AVE 1409 S KENNETH AVE 1334 S KLBOURN AVE 1346 S KEELER AVE 4008 W TAYLOR ST 1303 S LAWNDALE AVE 1507 S LAWNDALE AVE 1507 S LAWNDALE AVE 1437 S DRAKE AVE 4041 W 16TH ST 1610 S TRUMBULL AVE | Owned by City | RT-4 RM-5 RT-4 C1-2 RT-4 B3-2 RT-4 RT-4 RT-4 RT-4 RT-4 RT-4 RT-4 RT-4 | 24 WEST GARFIELD PARK 24 WEST GARFIELD PARK 24 WEST GARFIELD PARK 24 NORTH LAWNDALE 25 NORTH LAWNDALE 26 NORTH LAWNDALE 26 NORTH LAWNDALE 27 NORTH LAWNDALE 28 NORTH LAWNDALE 29 NORTH LAWNDALE 24 NORTH LAWNDALE 25 NORTH LAWNDALE 26 NORTH LAWNDALE 26 NORTH LAWNDALE 27 NORTH LAWNDALE 28 NORTH LAWNDALE 29 NORTH LAWNDALE 24 NORTH LAWNDALE 25 NORTH LAWNDALE 26 NORTH LAWNDALE 27 NORTH LAWNDALE 27 NORTH LAWNDALE 28 NORTH LAWNDALE 29 NORTH LAWNDALE 29 NORTH LAWNDALE 20 NORTH LAWNDALE 24 NORTH LAWNDALE 25 NORTH LAWNDALE 26 NORTH LAWNDALE 27 NORTH LAWNDALE 27 NORTH LAWNDALE 28 NORTH LAWNDALE 29 NORTH LAWNDALE 20 NORTH LAWNDALE 24 NORTH LAWNDALE 26 NORTH LAWNDALE 27 NORTH LAWNDALE 27 NORTH LAWNDALE 28 NORTH LAWNDALE 29 NORTH LAWNDALE 29 NORTH LAWNDALE 20 NORTH LAWNDALE 24 NORTH LAWNDALE 26 NORTH LAWNDALE 27 NORTH LAWNDALE | Unverified - Unverified - Partially Verified - Unverified - Unverified - Partially Verified - Unverified - Partially Verified - Partially Verified - Unverified - Partially Verified - | 10/4/1984 - 8/22/1977 - 4/3/1984 - 11/9/1973 - 9/19/1980 - 10/4/1976 - 1/28/1976 - 1/23/1975 - 10/30/1980 - 11/15/1978 - 9/1/1989 - 12/23/1987 - |
| 16-23-216-014-0000 16-15-412-029-0000 16-14-318-028-0000 16-12-318-028-0000 16-14-328-040-0000 16-22-217-011-0000 16-23-102-001-0000 16-22-13-017-00000 16-22-213-017-00000 16-22-200-023-0000 16-14-36-034-0000 16-14-36-034-0000 16-14-36-034-0000 16-13-308-027-0000 16-23-114-032-0000 16-23-114-032-0000 16-23-13-0000 16-23-13-00000 16-23-13-00000 16-23-13-00000 16-23-13-00000 16-23-13-00000 16-23-13-00000 16-23-13-00000 16-23-13-00000 16-23-13-00000 16-23-13-00000 16-23-13-00000 16-23-13-00000 16-23-13-000000 16-23-13-00000 16-23-13-00000 16-23-13-00000 16-23-13-00000 16-23-13-00000 16-23-13-00000 16-23-13-00000 16-23-13-00000 16-23-13-00000 16-23-13-000000 16-23-13-000000 16-23-13-000000000000000000000000000000000 | 1445 S ST LOUIS AVE 4031 W FIFTH AVE 914 SINDEPENDENCE BLVD 1532 S KEELER AVE 3714 W ROOSEVELT RD 1437 S TRUMBULL AVE 3859 W ROOSEVELT RD 1340 S KARLOV AVE 4025 W 16TH ST 1249 S KOSTNER AVE 3232 W FLOURNOY ST 3924 W ROOSEVELT RD 3842 W LEXINGTON ST 3555 W DOUGLAS BLVD 1516 S KENNETH AVE 1654 S DRAKE AVE 4312 W 14TH ST 3107 W LEXINGTON ST 1816 S PULASKI RD 1570 S WEELER AVE 3137 W DOUGLAS BLVD 1510 S KEELER AVE 3517 W DOUGLAS BLVD 1432 S PULASKI RD 1550 S TRUMBULL AVE 1337 S KOMENSKY AVE 1409 S KENNETH AVE 1534 S KILBOURN AVE 1534 S KILBOURN AVE 1534 S KEELER AVE 4008 W TAYLOR ST 1303 S LAWNDALE AVE 4353 W ROOSEVELT RD 1437 S DRAKE AVE 4401 W TAYLOR ST 1303 S LAWNDALE AVE 4353 W ROOSEVELT RD 1437 S DRAKE AVE 4401 W 16TH ST 1610 S TRUMBULL AVE 1337 S NOMENSKY AVE 4405 S TRUMBULL AVE 1335 S LAWNDALE AVE 4353 W ROOSEVELT RD 1437 S DRAKE AVE | Owned by City | RT-4 RM-5 RT-4 C1-2 RT-4 B3-2 RT-4 RT-4 RT-4 RT-4 RT-4 RT-4 RT-4 RT-4 | 24 WEST GARFIELD PARK 24 WEST GARFIELD PARK 24 NORTH LAWNDALE 25 RORTH LAWNDALE 26 NORTH LAWNDALE 27 NORTH LAWNDALE 28 NORTH LAWNDALE 29 NORTH LAWNDALE 24 NORTH LAWNDALE 24 NORTH LAWNDALE 25 NORTH LAWNDALE 26 NORTH LAWNDALE 26 NORTH LAWNDALE 27 NORTH LAWNDALE 28 NORTH LAWNDALE | Unverified - Unverified - Partially Verified - Unverified - Unverified - Unverified - Partially Verified - Unverified - Unverified - Unverified - Partially Verified - | 10/4/1984 - 8/22/1977 - 4/3/1984 - 11/9/1973 - 9/19/1980 - 10/4/1976 - 1/28/1976 - 1/23/1975 - 10/30/1980 - 11/15/1978 - 9/1/1989 - 12/23/1987 - |
| 16-23-216-014-0000 16-15-412-029-0000 16-14-318-028-0000 16-24-226-033-0000 16-14-328-040-0000 16-23-217-011-0000 16-23-102-001-0000 16-22-210-017-0000 16-22-210-017-0000 16-22-200-023-0000 16-14-306-027-0000 16-14-306-027-0000 16-23-214-032-0000 16-23-214-032-0000 16-23-214-032-0000 16-23-214-032-0000 16-23-110-032-0000 16-23-110-032-0000 16-23-110-032-0000 16-23-215-030-0000 16-23-215-030-0000 16-23-215-030-0000 16-23-215-030-0000 16-23-215-030-0000 16-23-215-030-0000 16-23-215-030-0000 16-23-215-030-0000 16-23-215-030-0000 16-23-215-030-0000 16-23-215-030-0000 16-23-215-030-0000 16-23-215-030-0000 16-23-110-030-0000 16-23-110-030-0000 16-23-110-030-0000 16-23-110-030-0000 16-23-110-030-0000 16-23-110-030-0000 16-23-110-030-0000 16-23-215-030-0000 16-23-215-030-0000 16-23-215-030-0000 16-23-215-030-0000 16-23-215-030-0000 16-23-215-030-0000 16-23-215-030-0000 16-23-215-030-0000 16-23-215-030-0000 16-23-215-030-0000 16-23-215-030-0000 16-23-215-030-0000 16-23-215-030-0000 16-23-215-030-0000 16-23-215-030-0000 16-23-215-030-0000 16-23-215-030-0000 16-23-215-030-0000 16-23-215-030-0000 16-23-215-030-0000 16-23-215-030-0000 16-23-215-030-0000 16-23-215-030-0000 16-23-215-030-0000 16-23-215-030-0000 | 1445 S ST LOUIS AVE 4031 W FIFTH AVE 914 SINDEPENDENCE BLVD 1532 S KEELER AVE 3714 W ROOSEVELT RD 1340 S KARLOV AVE 4025 W 16TH ST 1249 S KOSTNER AVE 3232 W FLOURNOY ST 3924 W ROOSEVELT RD 3842 W LEXINGTON ST 3924 W ROOSEVELT RD 3842 W LEXINGTON ST 3555 W DOUGLAS BLVD 1516 S KENNETH AVE 1654 S DRAKE AVE 4312 W 14TH ST 3107 W LEXINGTON ST 1816 S PULASKI RD 1340 S INDEPENDENCE BLVD 1510 S KEELER AVE 3517 W DOUGLAS BLVD 1332 S INDEPENDENCE BLVD 1332 S INDEPENDENCE BLVD 1332 S INDEPENDENCE BLVD 1335 S TRUMBULL AVE 1337 S KOMENSKY AVE 1409 S KENNETH AVE 1534 S KILBOURN AVE 1346 S KEELER AVE 4008 W TAYLOR ST 1303 S LAWNDALE AVE 4353 W ROOSEVELT RD 1437 S DRAKE AVE 4041 W 16TH ST 1610 S TRUMBULL AVE 1337 S DRAKE AVE 4041 W 16TH ST 1610 S TRUMBULL AVE 1330 S DRAKE AVE 4041 W 16TH ST 1610 S TRUMBULL AVE 3201 W FLOURNOY ST 1308 S PULASKI RD | Owned by City | RT-4 RM-5 RT-4 C1-2 RT-4 B3-2 RT-4 RT-4 RT-4 RT-4 RT-4 RT-4 RT-4 RT-4 | 24 WEST GARFIELD PARK 24 WEST GARFIELD PARK 24 NORTH LAWNDALE 25 NORTH LAWNDALE 26 NORTH LAWNDALE 27 NORTH LAWNDALE 28 NORTH LAWNDALE 29 NORTH LAWNDALE 24 NORTH LAWNDALE 25 NORTH LAWNDALE 26 NORTH LAWNDALE 27 NORTH LAWNDALE 28 NORTH LAWNDALE 28 NORTH LAWNDALE 29 NORTH LAWNDALE 24 NORTH LAWNDALE 25 NORTH LAWNDALE 26 NORTH LAWNDALE 27 NORTH LAWNDALE 28 NORTH LAWNDALE 29 NORTH LAWNDALE 29 NORTH LAWNDALE 20 NORTH LAWNDALE 20 NORTH LAWNDALE 21 NORTH LAWNDALE 22 NORTH LAWNDALE 24 NORTH LAWNDALE 25 NORTH LAWNDALE 26 NORTH LAWNDALE 27 NORTH LAWNDALE 28 NORTH LAWNDALE 29 NORTH LAWNDALE 20 NORTH LAWNDALE 20 NORTH LAWNDALE 21 NORTH LAWNDALE 24 NORTH LAWNDALE 25 NORTH LAWNDALE 26 NORTH LAWNDALE 27 NORTH LAWNDALE 27 NORTH LAWNDALE 28 NORTH LAWNDALE 29 NORTH LAWNDALE 20 NORTH LAWNDALE 21 NORTH LAWNDALE 24 NORTH LAWNDALE 25 NORTH LAWNDALE 26 NORTH LAWNDALE 27 NORTH LAWNDALE 27 NORTH LAWNDALE 28 NORTH LAWNDALE 29 NORTH LAWNDALE 24 NORTH LAWNDALE 26 NORTH LAWNDALE 27 NORTH LAWNDALE 27 NORTH LAWNDALE 28 NORTH LAWNDALE 29 NORTH LAWNDALE 29 NORTH LAWNDALE 20 NORTH LAWNDALE 20 NORTH LAWNDALE 24 NORTH LAWNDALE 25 NORTH LAWNDALE 26 NORTH LAWNDALE 27 NORTH LAWNDALE 27 NORTH LAWNDALE 27 NORTH LAWNDALE 28 N | Unverified - Unverified - Partially Verified - Unverified - Unverified - Unverified - Partially Verified - Unverified - Unverified - Unverified - Unverified - Unverified - Partially Verified - | 10/4/1984 - 8/22/1977 - 4/3/1984 - 11/9/1973 - 9/19/1980 - 10/4/1976 - 1/28/1976 - 1/23/1975 - 10/30/1980 - 11/15/1978 - 9/11/1989 - 12/23/1987 - 10/30/1980 - |
| 16-23-216-014-0000 16-15-412-029-0000 16-14-318-028-0000 16-12-318-028-0000 16-14-328-040-0000 16-22-217-011-0000 16-23-102-001-0000 16-22-13-017-00000 16-22-213-017-00000 16-22-200-023-0000 16-14-36-034-0000 16-14-36-034-0000 16-14-36-034-0000 16-13-308-027-0000 16-23-114-032-0000 16-23-114-032-0000 16-23-13-0000 16-23-13-00000 16-23-13-00000 16-23-13-00000 16-23-13-00000 16-23-13-00000 16-23-13-00000 16-23-13-00000 16-23-13-00000 16-23-13-00000 16-23-13-00000 16-23-13-00000 16-23-13-00000 16-23-13-000000 16-23-13-00000 16-23-13-00000 16-23-13-00000 16-23-13-00000 16-23-13-00000 16-23-13-00000 16-23-13-00000 16-23-13-00000 16-23-13-00000 16-23-13-000000 16-23-13-000000 16-23-13-000000000000000000000000000000000 | 1445 S ST LOUIS AVE 4031 W FIFTH AVE 914 SINDEPENDENCE BLVD 1532 S KEELER AVE 3714 W ROOSEVELT RD 1437 S TRUMBULL AVE 3859 W ROOSEVELT RD 1340 S KARLOV AVE 4025 W 16TH ST 1249 S KOSTNER AVE 3232 W FLOURNOY ST 3924 W ROOSEVELT RD 3842 W LEXINGTON ST 3555 W DOUGLAS BLVD 1516 S KENNETH AVE 1654 S DRAKE AVE 4312 W 14TH ST 3107 W LEXINGTON ST 1816 S PULASKI RD 1570 S WEELER AVE 3137 W DOUGLAS BLVD 1510 S KEELER AVE 3517 W DOUGLAS BLVD 1432 S PULASKI RD 1550 S TRUMBULL AVE 1337 S KOMENSKY AVE 1409 S KENNETH AVE 1534 S KILBOURN AVE 1534 S KILBOURN AVE 1534 S KEELER AVE 4008 W TAYLOR ST 1303 S LAWNDALE AVE 4353 W ROOSEVELT RD 1437 S DRAKE AVE 4401 W TAYLOR ST 1303 S LAWNDALE AVE 4353 W ROOSEVELT RD 1437 S DRAKE AVE 4401 W 16TH ST 1610 S TRUMBULL AVE 1337 S NOMENSKY AVE 4405 S TRUMBULL AVE 1335 S LAWNDALE AVE 4353 W ROOSEVELT RD 1437 S DRAKE AVE | Owned by City | RT-4 RM-5 RT-4 C1-2 RT-4 B3-2 RT-4 RT-4 RT-4 RT-4 RT-4 RT-4 RT-4 RT-4 | 24 WEST GARFIELD PARK 24 WEST GARFIELD PARK 24 NORTH LAWNDALE 25 RORTH LAWNDALE 26 NORTH LAWNDALE 27 NORTH LAWNDALE 28 NORTH LAWNDALE 29 NORTH LAWNDALE 24 NORTH LAWNDALE 24 NORTH LAWNDALE 25 NORTH LAWNDALE 26 NORTH LAWNDALE 26 NORTH LAWNDALE 27 NORTH LAWNDALE 28 NORTH LAWNDALE | Unverified - Unverified - Partially Verified - Unverified - Unverified - Unverified - Partially Verified - Unverified - Unverified - Unverified - Partially Verified - | 10/4/1984 - 8/22/1977 - 4/3/1984 - 11/9/1973 - 9/19/1980 - 10/4/1976 - 1/28/1976 - 1/23/1975 - 10/30/1980 - 11/15/1978 - 9/1/1989 - 12/23/1987 - |

| 16-22-229-043-0000 16-22-224-033-0000 | | | | | | |
|------------------------------------------------------------------------------------------------------------------------------------------------------------------------------------------------------------------------------------------------------------------------------------------------------------------------------------------------------------------------------------------------------------------------------------------------------------------------------------------------------------------------------------------------------------------------------------------------------------------------------------------------------------------------------------------------------------------------------------------------------------------------------------------------------------------------------------------------------------------------------------------------------------------------------------------------------------------------------------------------------------------------------------------------------------------------------------------------------------------------------------------------------------------------------------------------------------------|--------------------------------------------------------------------------------------------------------------------------------------------------------------------------------------------------------------------------------------------------------------------------------------------------------------------------------------------------------------------------------------------------------------------------------------------------------------------------------------------------------------------------------------------------------------------------------------------------------------------------------------------------------------------------------------------------------------------------------------------------------------------------------------------------------------------------------------------------------------------------------------------------------------------------------------------------------------------------------------------------------------------------------------------------------------------------------------------------------------------------------------------------------------------------------------------------------------------------------------------------------------------------------------------------------------------------------------------------------------------------------------------------------------------------------------------------------------------------------------------------------------------------------------------------------------------------------------------------------------------------------------------------------------------------------------------------------------------------------------------------------------------------------------------------------------------------------------------------------------------------------------------------------------------------------------------------------------------------------------------------------------------------------------------------------------------------------------------------------------------------------|-----------------------------------------------------------------------------------------------------------------------------------------------------------------------------------------------------------------------------------------------------------------------------------------------------------------------------------------------------------------------------------------------------------------------------------------------------------------------------------------------------------------------------------------------------------------------------------------------------------------------------------------------------------------------------------------------------------------------------------------------------------------------------------------------------------------------------------------------------------------------------------------------------------------------------------------------------------------------------------------------------------------------------------|----------------------------------------------------------------------------------------------------------------------------------------------------------------------------------------------|--------------------------------------------------------------------------------------------------------------------------------------------------------------------------------------------------------------------------------------------------------------------------------------------------------------------------------------------------------------------------------------------------------------------------------------------------------------------------------------------------------------------------------------------------------------------------------------------------------------------------------------------------------------------------------------------------------------------------------------------------------------------------------------------------------------------------------------------------------------------------------------------------------------------------------------------------------------------------------------------------------------------------------------------------------------------------------------------------------------------------------------------------------------------------------------------------------------------------------------------------------------------------------------------------------------------------------------------------------------------------------------------------------------------------------------------------------------------------------------------------------------------------------------------------------------------------------------------------------------------------------------------------------------------------------------------------------------------------------------------------------------------------------------------------------------------------------------------------------------------------------------------------------------------------------------------------------------------------------------------------------------------------------------------------------------------------------------------------------------------------------|-------------------------------------------------------------------------------------------------------------------------------------------------------------------------------------------------------------------------------------------------------------------------------------------------------------------------------------------------------------------------------------------------------------------------------------------------------------------------------------------------------------------------------------------------------------------------------------------------------------------------------------------------------------------------------------------------------------------------------------------------------------------------------------------------------------------------------------------------------------------------------------------------------------------------------------------------------------------------------------------------------------------------------------------------------------------------------------------------------------------------------------------------------------------------------------------------------------------------------------------------------------------------------------------------------------------------------------------------------------------------------------------------------------------------------------------------------------------------------------------------------------------------------------------------------------------------------------------------------------------------------------------------------------------------------------------------------------------------------------------------------------------------------------------------------------------------------------------------------------------------------------------------------------------------------------------------------------------------------------------------------------------------------|------------------------------------------------------------------------------------------------------------------------------------------------------------|
| | 4048 W 16TH ST | Owned by City - | B3-2 | 24 NORTH LAWNDALE | Unverified - | 8/22/1977 - |
| 16-14-302-033-0000 | 1546 S KILDARE AVE 3818 W FLOURNOY ST | Owned by City - Owned by City - | RT-4 RT-4 | 24 NORTH LAWNDALE 24 WEST GARFIELD PARK | Partially Verified Partially Verified | 3/9/1982 - |
| 16-22-223-025-0000 | 1522 S KOLIN AVE | Owned by City - | RT-4 | 24 NORTH LAWNDALE | Partially Verified | 9/25/1969 - |
| 16-13-312-043-0000 | 3102 W ARTHINGTON ST | Owned by City - | RT-4 | 24 EAST GARFIELD PARK | Partially Verified | 3/24/1982 - |
| 16-23-114-002-0000 | 3945 W 14TH ST | Owned by City - | RT-4 | 24 NORTH LAWNDALE | Unverified - | |
| 16-23-128-016-0000 | 1545 S LAWNDALE AVE | Owned by City - | RT-4 | 24 NORTH LAWNDALE | Unverified - | - |
| 16-14-317-041-0000 | 3905 W ARTHINGTON ST | Owned by City - | RT-4 | 24 WEST GARFIELD PARK | Partially Verified | 5/27/1981 - |
| 16-23-217-022-0000 | 1438 S HOMAN AVE | Owned by City - | RT-4 | 24 NORTH LAWNDALE | Partially Verified - | - |
| 16-14-401-043-0000 | 611 S ST LOUIS AVE | Owned by City - | M1-3 | 24 EAST GARFIELD PARK | Partially Verified | 12/14/1998 - |
| 16-23-120-027-0000 | 1446 S MILLARD AVE | Owned by City - | RT-4 | 24 NORTH LAWNDALE | Partially Verified | 1/29/1975 - |
| 16-22-202-046-0000 | 4255 W ROOSEVELT RD | Owned by City - | C1-2 | 24 NORTH LAWNDALE | Partially Verified | 8/22/1977 - |
| 16-23-214-025-0000 | 1438 S DRAKE AVE | Owned by City - | RT-4 | 24 NORTH LAWNDALE | Partially Verified - | - |
| 16-23-223-002-0000 | 1503 S DRAKE AVE | Owned by City - | RT-4 | 24 NORTH LAWNDALE | Partially Verified - | |
| 16-22-219-034-0000 | 1444 S KEDVALE AVE | Owned by City - | RT-4 | 24 NORTH LAWNDALE | Partially Verified | 10/22/1974 - |
| 16-15-312-026-0000 | 4738 W FIFTH AVE | Owned by City - | M1-2 RT-4 | 24 AUSTIN | Unverified - | 1/6/1989 - |
| 16-23-118-012-0000 16-23-303-031-0000 | 1459 S HAMLIN AVE 1618 S HAMLIN AVE | Owned by City - Owned by City - | RT-4 | 24 NORTH LAWNDALE 24 NORTH LAWNDALE | Partially Verified Unverified - | 1/0/1989 - |
| 16-23-305-031-0000 | 1649 S RIDGEWAY AVE | Owned by City - | RT-4 | 24 NORTH LAWNDALE | Unverified - | - |
| 16-15-412-009-0000 | 4037 W FIFTH AVE | Owned by City - | RT-4 | 24 WEST GARFIELD PARK | Unverified - | _ |
| 16-23-128-032-0000 | 3658 W 16TH ST | Owned by City - | B3-2 | 24 NORTH LAWNDALE | Partially Verified - | _ |
| 16-14-422-021-0000 | 3518 W GRENSHAW ST | Owned by City - | RT-4 | 24 NORTH LAWNDALE | Partially Verified | 9/10/1976 - |
| 16-22-405-025-0000 | 1653 S KEDVALE AVE | Owned by City - | RS-3 | 24 NORTH LAWNDALE | Unverified - | - |
| 16-22-202-041-0000 | 1250 S TRIPP AVE | Owned by City - | RT-4 | 24 NORTH LAWNDALE | Unverified - | - |
| 16-22-413-026-0000 | 1808 S PULASKI RD | Owned by City - | C1-2 | 24 NORTH LAWNDALE | Unverified - | - |
| 16-22-209-036-0000 | 4306 W 14TH ST | Owned by City - | RT-4 | 24 NORTH LAWNDALE | Partially Verified | 1/6/1983 - |
| 16-22-211-046-0000 | 1357 S TRIPP AVE | Owned by City - | RT-4 | 24 NORTH LAWNDALE | Partially Verified | 1/12/1976 - |
| 16-23-216-015-0000 | 1447 S ST LOUIS AVE | Owned by City - | RT-4 | 24 NORTH LAWNDALE | Partially Verified - | - |
| 16-15-312-033-0000 | 4712 W FIFTH AVE | Owned by City - | M1-2 | 24 AUSTIN | Unverified - | = |
| 16-13-316-014-0000 | 3137 W ARTHINGTON ST | Owned by City - | RT-4 | 24 EAST GARFIELD PARK | Partially Verified | 5/21/1975 - |
| 16-22-406-029-0000 | 1628 S KOMENSKY AVE | Owned by City - | RS-3 | 24 NORTH LAWNDALE | Partially Verified | 10/30/1980 - |
| 16-15-410-002-0000 | 4157 W FIFTH AVE | Owned by City - | RT-4 | 24 WEST GARFIELD PARK | Partially Verified | 6/11/1980 - |
| 16-22-110-034-0000 | 1430 S KOSTNER AVE | Owned by City - | RT-4 | 24 NORTH LAWNDALE | Partially Verified | 10/7/1988 - |
| 16-23-110-030-0000 | 1334 S INDEPENDENCE BLVD | Owned by City - | RT-4 | 24 NORTH LAWNDALE | Partially Verified | 9/7/1989 - |
| 16-14-400-012-0000 | 3536 W FLOURNOY ST | Owned by City - | RT-4 | 24 EAST GARFIELD PARK | Unverified - | - |
| 16-23-403-019-0000 16-22-215-014-0000 | 1653 S TRUMBULL AVE 1345 S KOMENSKY AVE | Owned by City - | RT-4 RT-4 | 24 NORTH LAWNDALE 24 NORTH LAWNDALE | Partially Verified - | 12/16/1974 - |
| 16-23-214-024-0000 | 1434 S DRAKE AVE | Owned by City - Owned by City - | RT-4 | 24 NORTH LAWNDALE | Partially Verified Partially Verified - | 12/10/15/4 |
| 16-14-408-002-0000 | 3553 W LEXINGTON ST | Owned by City - | RT-4 | 24 EAST GARFIELD PARK | Partially Verified | 12/28/1979 - |
| 16-23-105-012-0000 | 1227 S LAWNDALE AVE | Owned by City - | RT-4 | 24 NORTH LAWNDALE | Partially Verified | 2/28/1978 - |
| 16-15-327-019-0000 | 4448 W GRENSHAW ST | Owned by City - | M2-2 | 24 NORTH LAWNDALE | Partially Verified | 5/9/1978 - |
| 16-23-215-004-0000 | 3513 W DOUGLAS BLVD | Owned by City - | RT-4 | 24 NORTH LAWNDALE | Unverified - | 3,3,13.0 |
| 16-23-303-033-0000 | 1626 S HAMLIN AVE | Owned by City - | RT-4 | 24 NORTH LAWNDALE | Unverified - | - |
| 16-13-312-017-0000 | 3125 W POLK ST | Owned by City - | RT-4 | 24 EAST GARFIELD PARK | Unverified - | _ |
| 16-15-413-030-0000 | 4036 W POLK ST | Owned by City - | RS-3 | 24 WEST GARFIELD PARK | Partially Verified | 5/16/1973 - |
| 16-23-100-007-0000 | 3940 W ROOSEVELT RD | Owned by City - | C1-2 | 24 NORTH LAWNDALE | Partially Verified | 1/26/1981 - |
| 16-22-202-047-0000 | 2141 S KILDARE AVE | Owned by City - | RS-3 | 24 NORTH LAWNDALE | Partially Verified | 9/20/1973 - |
| 16-23-126-022-0000 | 1522 S RIDGEWAY AVE | Owned by City - | RT-4 | 24 NORTH LAWNDALE | Partially Verified | 4/13/1976 - |
| 16-15-316-007-0000 | 749 S KOLMAR AVE | Owned by City - | RS-3 | 24 WEST GARFIELD PARK | Unverified - | - |
| 16-23-214-031-0000 | 3551 W DOUGLAS BLVD | Owned by City - | RT-4 | 24 NORTH LAWNDALE | Unverified - | = |
| 16-15-417-022-0000 | 4105 W ARTHINGTON ST | Owned by City - | RS-3 | 24 WEST GARFIELD PARK | Partially Verified | 10/22/1979 - |
| 16-13-325-027-0000 | 1122 S ALBANY AVE | Owned by City - | RT-4 | 24 NORTH LAWNDALE | Partially Verified | 12/27/1978 - |
| 16-13-320-006-0000 | 3126 W FILLMORE ST | Owned by City - | M1-2 | 24 NORTH LAWNDALE | Partially Verified | 6/11/1980 - |
| 16-23-105-010-0000 16-23-114-006-0000 | 1219 S LAWNDALE AVE 3935 W 14TH ST | Owned by City - | RT-4 RT-4 | 24 NORTH LAWNDALE 24 NORTH LAWNDALE | Partially Verified | 12/19/1975 - |
| 16-23-114-006-0000 | 1544 S KILDARE AVE | Owned by City - Owned by City - | RT-4 | 24 NORTH LAWNDALE | Partially Verified Partially Verified | 11/9/1973 - 12/28/1979 - |
| 16-23-110-037-0000 | 1338 S INDEPENDENCE BLVD | Owned by City - | RT-4 | 24 NORTH LAWNDALE | Partially Verified | 9/7/1989 - |
| 16-23-122-031-0000 | 1536 S HARDING AVE | Owned by City - | RT-4 | 24 NORTH LAWNDALE | Partially Verified | 9/29/1987 - |
| 16-23-224-037-0000 | 1542 S TRUMBULL AVE | Owned by City - | RT-4 | 24 NORTH LAWNDALE | Partially Verified - | 3/23/1307 |
| | | | M1-2 | 24 NORTH LAWNDALE | Partially Verified | 8/31/1986 - |
| | 3122 W FILLMORE ST | Owned by City - | | | | |
| 16-13-320-007-0000 | 3122 W FILLMORE ST 1245 S MILLARD AVE | | RT-4 | 24 NORTH LAWNDALE | Unverified - | _ |
| | 3122 W FILLMORE ST 1245 S MILLARD AVE 4042 W POLK ST | Owned by City - | RT-4 RS-3 | 24 NORTH LAWNDALE 24 WEST GARFIELD PARK | | 10/16/1970 - |
| 16-13-320-007-0000 16-23-106-020-0000 | 1245 S MILLARD AVE | | | | Unverified - Partially Verified - Partially Verified - | 10/16/1970 - - |
| 16-13-320-007-0000 16-23-106-020-0000 16-15-413-028-0000 | 1245 S MILLARD AVE 4042 W POLK ST | Owned by City - Owned by City - | RS-3 | 24 WEST GARFIELD PARK | Partially Verified | 10/16/1970 - - - |
| 16-13-320-007-0000 16-23-106-020-0000 16-15-413-028-0000 16-23-306-008-0000 | 1245 S MILLARD AVE 4042 W POLK ST 1623 S LAWNDALE AVE | Owned by City - Owned by City - Owned by City - | RS-3 RT-4 | 24 WEST GARFIELD PARK 24 NORTH LAWNDALE | Partially Verified Partially Verified - | 10/16/1970 - - - - |
| 16-13-320-007-0000 16-23-106-020-0000 16-15-413-028-0000 16-23-306-008-0000 16-23-217-005-0000 | 1245 S MILLARD AVE 4042 W POLK ST 1623 S LAWNDALE AVE 1421 S TRUMBULL AVE | Owned by City - Owned by City - Owned by City - Owned by City - | RS-3 RT-4 RT-4 | 24 WEST GARFIELD PARK 24 NORTH LAWNDALE 24 NORTH LAWNDALE | Partially Verified Partially Verified - Unverified - | 10/16/1970 - - - - 2/8/1982 - |
| 16-13-320-007-0000 16-23-106-020-0000 16-15-413-028-0000 16-23-306-008-0000 16-23-217-005-0000 16-23-306-015-0000 | 1245 S MILLARD AVE 4042 W POLK ST 1623 S LAWNDALE AVE 1421 S TRUMBULL AVE 1649 S LAWNDALE AVE 133 S CENTRAL PARK AVE 1601 S RIDGEWAY AVE | Owned by City - | RS-3 RT-4 RT-4 RT-4 | 24 WEST GARFIELD PARK 24 NORTH LAWNDALE 24 NORTH LAWNDALE 24 NORTH LAWNDALE | Partially Verified Partially Verified Unverified Partially Verified | - - - |
| 16-13-320-007-0000 16-23-106-020-0000 16-13-413-028-0000 16-23-306-008-0000 16-23-306-015-0000 16-14-404-005-0000 16-13-305-041-0000 16-23-305-041-0000 | 1245 S MILLARD AVE 4042 W POLK ST 1623 S LAWNDALE AVE 1421 S TRUMBULL AVE 1649 S LAWNDALE AVE 713 S CENTRAL PARK AVE 1601 S RIOSEWAY AVE 3155 W OGDEN AVE | Owned by City | RS-3 RT-4 RT-4 RT-4 RT-4 B3-2 B3-2 | 24 WEST GARFIELD PARK 24 NORTH LAWNDALE 24 NORTH LAWNDALE 24 NORTH LAWNDALE 24 EAST GARFIELD PARK 24 NORTH LAWNDALE 24 NORTH LAWNDALE 24 NORTH LAWNDALE | Partially Verified Partially Verified Unverified Partially Verified Partially Verified Unverified Partially Verified Partially Verified | - - - |
| 16-13-320-007-0000 16-23-106-020-0000 16-13-413-028-0000 16-23-306-008-0000 16-23-306-015-0000 16-23-306-015-0000 16-14-404-005-0000 16-23-305-041-0000 16-23-305-041-0000 16-23-400-063-0000 | 1245 S MILLARD AVE 4042 W POLK ST 1623 S LAWNDALE AVE 1421 S TRUMBULL AVE 1649 S LAWNDALE AVE 713 S CENTRAL PARK AVE 1601 S RIDGEWAY AVE 3155 W OGDEN AVE 1648 S DRAKE AVE | Owned by City - | RS-3 RT-4 RT-4 RT-4 RT-4 B3-2 B3-2 RT-4 | 24 WEST GARFIELD PARK 24 NORTH LAWNDALE 24 NORTH LAWNDALE 24 NORTH LAWNDALE 24 EAST GARFIELD PARK 24 NORTH LAWNDALE 24 NORTH LAWNDALE 24 NORTH LAWNDALE 24 NORTH LAWNDALE | Partially Verified Partially Verified Unverified Partially Verified Partially Verified Unverified Partially Verified Partially Verified Partially Verified | - - - |
| 16-13-320-007-0000 16-23-106-020-0000 16-15-413-028-0000 16-23-306-008-0000 16-23-306-015-0000 16-23-306-015-0000 16-23-305-041-0000 16-23-305-041-0000 16-23-400-063-0000 16-15-416-022-0000 | 1245 S MILLARD AVE 4042 W POLK ST 1623 S LAWNDALE AVE 1421 S TRUMBULL AVE 1649 S LAWNDALE AVE 133 S CENTRAL PARK AVE 1601 S RIDGEWAY AVE 3155 W OGDEN AVE 1648 S DRAKE AVE 4228 W TAYLOR ST | Owned by City - | RS-3 RT-4 RT-4 RT-4 RT-4 B3-2 B3-2 RT-4 M1-2 | 24 WEST GARFIELD PARK 24 NORTH LAWNDALE 24 NORTH LAWNDALE 24 NORTH LAWNDALE 24 EAST GARFIELD PARK 24 NORTH LAWNDALE 24 NORTH LAWNDALE 24 NORTH LAWNDALE 24 NORTH LAWNDALE 24 WEST GARFIELD PARK | Partially Verified Partially Verified Unverified Partially Verified Partially Verified Unverified Partially Verified Partially Verified Unverified Unverified Unverified | - - - |
| 16-13-320-007-0000 16-23-106-020-0000 16-13-413-028-0000 16-23-306-008-0000 16-23-306-015-0000 16-14-04-005-0000 16-13-305-041-0000 16-23-305-041-0000 16-23-400-063-0000 16-15-416-022-0000 16-13-305-032-0000 | 1245 S MILLARD AVE 4042 W POLK ST 1623 S LAWNDALE AVE 1421 S TRUMBULL AVE 1649 S LAWNDALE AVE 713 S CENTRAL PARK AVE 1601 S RIDGEWAY AVE 3155 W OGDEN AVE 1648 S DRAKE AVE 4228 W TAYLOR ST 1634 S LAWNDALE AVE | Owned by City - | RS-3 RT-4 RT-4 RT-4 RT-4 B3-2 B3-2 RT-4 M1-2 RT-4 | 24 WEST GARFIELD PARK 24 NORTH LAWNDALE 24 NORTH LAWNDALE 24 NORTH LAWNDALE 24 EAST GARFIELD PARK 24 NORTH LAWNDALE 24 NORTH LAWNDALE 24 NORTH LAWNDALE 24 WEST GARFIELD PARK 24 WEST GARFIELD PARK 24 NORTH LAWNDALE | Partially Verified Partially Verified Unverified - Partially Verified Unverified - Partially Verified - Partially Verified - Partially Verified - Unverified - Unverified - Unverified - Unverified - | 2/8/1982 - - - - - - |
| 16-13-320-007-0000 16-23-106-020-0000 16-13-413-028-0000 16-23-306-008-0000 16-23-306-015-0000 16-14-404-005-0000 16-23-305-041-0000 16-23-305-041-0000 16-23-400-063-0000 16-15-416-022-0000 16-13-427-036-0000 16-13-427-036-0000 | 1245 S MILLARD AVE 4042 W POLK ST 1623 S LAWNDALE AVE 1421 S TRUMBULL AVE 1649 S LAWNDALE AVE 713 S CENTRAL PARK AVE 1601 S RIDGEWAY AVE 3155 W OGDEN AVE 1648 S DRAKE AVE 4228 W TAYLOR ST 1634 S LAWNDALE AVE 4114 W ROOSEVELT RD | Owned by City - | RS-3 RT-4 RT-4 RT-4 RT-4 B3-2 B3-2 RT-4 M1-2 RT-4 C1-2 | 24 WEST GARFIELD PARK 24 NORTH LAWNDALE 24 NORTH LAWNDALE 24 NORTH LAWNDALE 24 EAST GARFIELD PARK 24 NORTH LAWNDALE 24 NORTH LAWNDALE 24 NORTH LAWNDALE 24 WEST GARFIELD PARK 24 NORTH LAWNDALE 24 NORTH LAWNDALE 24 NORTH LAWNDALE 24 NORTH LAWNDALE | Partially Verified Partially Verified Unverified Partially Verified Partially Verified Unverified Partially Verified Partially Verified Unverified Unverified Unverified Partially Verified Partially Verified Partially Verified | 2/8/1982 - - - - - - - - - - - - - - - - - - - |
| 16-13-320-007-0000 16-23-106-020-0000 16-13-413-028-0000 16-23-306-008-0000 16-23-306-015-0000 16-23-306-015-0000 16-23-305-041-0000 16-24-301-003-0000 16-24-301-003-0000 16-23-305-032-0000 16-15-416-022-0000 16-15-427-036-0000 16-12-427-036-0000 | 1245 S MILLARD AVE 4042 W POLK ST 1623 S LAWNDALE AVE 1421 S TRUMBULL AVE 1649 S LAWNDALE AVE 135 S CENTRAL PARK AVE 1601 S RIDGEWAY AVE 3155 W OGDEN AVE 1648 S DRAKE AVE 4228 W TAYLOR ST 1634 S LAWNDALE AVE 4114 W ROOSEVELT RD 1353 S KOMENSKY AVE | Owned by City - | RS-3 RT-4 RT-4 RT-4 RT-4 B3-2 B3-2 RT-4 M1-2 RT-4 C1-2 RT-4 | 24 WEST GARFIELD PARK 24 NORTH LAWNDALE 24 NORTH LAWNDALE 24 NORTH LAWNDALE 24 EAST GARFIELD PARK 24 NORTH LAWNDALE 24 NORTH LAWNDALE 24 NORTH LAWNDALE 24 WEST GARFIELD PARK 24 NORTH LAWNDALE 24 WEST GARFIELD PARK 24 NORTH LAWNDALE 24 NORTH LAWNDALE 24 NORTH LAWNDALE | Partially Verified Partially Verified Unverified Partially Verified Partially Verified Unverified Partially Verified Partially Verified Unverified Unverified Unverified Unverified Partially Verified Partially Verified Partially Verified Partially Verified | 2/8/1982 - - - - - - |
| 16-13-320-007-0000 16-23-106-020-0000 16-13-413-028-0000 16-23-306-008-0000 16-23-306-015-0000 16-13-306-015-0000 16-14-404-005-0000 16-23-305-041-0000 16-23-305-041-0000 16-23-400-063-0000 16-15-416-022-0000 16-15-427-036-0000 16-15-427-036-0000 16-22-215-018-00000 16-22-215-018-00000 | 1245 S MILLARD AVE 4042 W POLK ST 1623 S LAWNDALE AVE 1421 S TRUMBULL AVE 1649 S LAWNDALE AVE 1313 S CENTRAL PARK AVE 1601 S RIDGEWAY AVE 3155 W OGDEN AVE 1648 S DRAKE AVE 4228 W TAYLOR ST 1634 S LAWNDALE AVE 4114 W ROOSEVELT RD 1333 S KOMENSKY AVE 1603 S CENTRAL PARK AVE | Owned by City - | RS-3 RT-4 RT-4 RT-4 B3-2 B3-2 RT-4 M1-2 RT-4 C1-2 RT-4 B3-2 | 24 WEST GARFIELD PARK 24 NORTH LAWNDALE 24 NORTH LAWNDALE 24 NORTH LAWNDALE 24 EAST GARFIELD PARK 24 NORTH LAWNDALE 24 NORTH LAWNDALE 24 NORTH LAWNDALE 24 WEST GARFIELD PARK 24 NORTH LAWNDALE | Partially Verified Partially Verified Unverified - Partially Verified Unverified - Partially Verified - Partially Verified - Unverified - Unverified - Unverified - Partially Verified Partially Verified Partially Verified Unverified | 2/8/1982 - - - - - - - - - - - - - - - - - - - |
| 16-13-320-007-0000 16-23-106-020-0000 16-23-306-008-0000 16-23-306-008-0000 16-23-306-015-0000 16-23-306-015-0000 16-23-305-041-0000 16-23-305-041-0000 16-23-305-031-0000 16-23-305-032-0000 16-15-416-022-0000 16-23-305-032-0000 16-15-427-036-0000 16-23-400-001-0000 16-23-400-001-0000 | 1245 S MILLARD AVE 4042 W POLK ST 1623 S LAWNDALE AVE 1421 S TRUMBULL AVE 1649 S LAWNDALE AVE 713 S CENTRAL PARK AVE 1601 S RIOGEWAY AVE 3155 W OGDEN AVE 1648 S DRAKE AVE 4228 W TAYLOR ST 1634 S LAWNDALE AVE 4114 W ROOSEVELT RD 1353 S KOMENSKY AVE 1603 S CENTRAL PARK AVE 4035 W FIFTH AVE | Owned by City - | RS-3 RT-4 RT-4 RT-4 B3-2 B3-2 RT-4 M1-2 RT-4 C1-2 RT-4 B3-2 RT-4 | 24 WEST GARFIELD PARK 24 NORTH LAWNDALE 24 NORTH LAWNDALE 24 NORTH LAWNDALE 24 RORTH LAWNDALE 24 NORTH LAWNDALE 24 NORTH LAWNDALE 24 NORTH LAWNDALE 24 WEST GARFIELD PARK 24 NORTH LAWNDALE 24 WEST GARFIELD PARK | Partially Verified Partially Verified Unverified Partially Verified Partially Verified Unverified Partially Verified Partially Verified Unverified Unverified Partially Verified Partially Verified Unverified Unverified Unverified Unverified Unverified Unverified Unverified | 2/8/1982 - - - - - - 2/18/1986 - 6/8/1987 - |
| 16-13-320-007-0000 16-23-106-020-0000 16-13-413-028-0000 16-23-306-008-0000 16-23-306-015-0000 16-13-306-015-0000 16-14-404-005-0000 16-23-305-041-0000 16-23-305-041-0000 16-23-400-063-0000 16-15-416-022-0000 16-15-427-036-0000 16-15-427-036-0000 16-22-215-018-00000 16-22-215-018-00000 | 1245 S MILLARD AVE 4042 W POLK ST 1623 S LAWNDALE AVE 1421 S TRUMBULL AVE 1649 S LAWNDALE AVE 1313 S CENTRAL PARK AVE 1601 S RIDGEWAY AVE 3155 W OGDEN AVE 1648 S DRAKE AVE 4228 W TAYLOR ST 1634 S LAWNDALE AVE 4114 W ROOSEVELT RD 1333 S KOMENSKY AVE 1603 S CENTRAL PARK AVE | Owned by City - | RS-3 RT-4 RT-4 RT-4 B3-2 B3-2 RT-4 M1-2 RT-4 C1-2 RT-4 B3-2 RT-4 RT-4 | 24 WEST GARFIELD PARK 24 NORTH LAWNDALE 24 NORTH LAWNDALE 24 NORTH LAWNDALE 24 EAST GARFIELD PARK 24 NORTH LAWNDALE 24 NORTH LAWNDALE 24 NORTH LAWNDALE 24 NORTH LAWNDALE 24 WEST GARFIELD PARK 24 NORTH LAWNDALE 24 NORTH LAWNDALE 24 NORTH LAWNDALE 24 NORTH LAWNDALE 24 WEST GARFIELD PARK 24 NORTH LAWNDALE 24 NORTH LAWNDALE 24 WEST GARFIELD PARK 24 WEST GARFIELD PARK 26 NORTH LAWNDALE 27 WEST GARFIELD PARK 27 NORTH LAWNDALE | Partially Verified Partially Verified Unverified - Partially Verified Partially Verified Unverified - Partially Verified - Partially Verified - Unverified - Unverified - Unverified - Partially Verified Partially Verified Unverified - Partially Verified Unverified - Unverified - Unverified - Partially Verified Unverified - Partially Verified Partially Verified | 2/8/1982 - - - - - - 2/18/1986 - 6/8/1987 - - - - - - - - - - - - - - - - - - - |
| 16-13-320-007-0000 16-23-106-020-0000 16-13-413-028-0000 16-23-306-008-0000 16-23-306-015-0000 16-13-410-0000 16-13-404-005-0000 16-23-305-041-0000 16-23-305-031-0000 16-23-400-063-0000 16-15-416-022-0000 16-15-427-036-0000 16-22-215-018-0000 16-22-215-018-0000 16-15-412-010-0000 16-15-412-010-0000 16-15-412-010-0000 16-15-412-010-0000 16-15-412-010-0000 16-15-412-010-0000 16-15-412-010-0000 16-15-412-010-0000 | 1245 S MILLARD AVE 4042 W POLK ST 1623 S LAWNDALE AVE 1421 S TRUMBULL AVE 1649 S LAWNDALE AVE 135 S CENTRAL PARK AVE 1601 S RIDGEWAY AVE 3155 W OGDEN AVE 1488 S DRAKE AVE 4228 W TAYLOR ST 1634 S LAWNDALE AVE 4114 W ROOSEVELT RD 1353 S KOMENSKY AVE 1603 S CENTRAL PARK AVE 4035 W FIFTH AVE | Owned by City | RS-3 RT-4 RT-4 RT-4 B3-2 B3-2 RT-4 M1-2 RT-4 C1-2 RT-4 B3-2 RT-4 | 24 WEST GARFIELD PARK 24 NORTH LAWNDALE 24 NORTH LAWNDALE 24 NORTH LAWNDALE 24 RORTH LAWNDALE 24 NORTH LAWNDALE 24 NORTH LAWNDALE 24 NORTH LAWNDALE 24 WEST GARFIELD PARK 24 NORTH LAWNDALE 24 WEST GARFIELD PARK | Partially Verified Partially Verified Unverified - Partially Verified Unverified - Partially Verified - Partially Verified - Unverified - Unverified - Partially Verified Unverified - Partially Verified Unverified - Partially Verified Unverified - Partially Verified Partially Verified Partially Verified Partially Verified | 2/8/1982 - - - - - - 2/18/1986 - 6/8/1987 - |
| 16-13-320-007-0000 16-23-106-020-0000 16-13-413-028-0000 16-23-306-008-0000 16-23-306-015-0000 16-23-306-015-0000 16-23-305-041-0000 16-24-301-003-0000 16-23-305-032-0000 16-15-416-022-0000 16-23-305-032-0000 16-15-416-022-0000 16-23-400-001-0000 16-22-215-018-0000 16-22-215-018-0000 16-22-215-018-0000 16-22-215-018-0000 16-22-215-018-0000 16-22-215-018-0000 | 1245 S MILLARD AVE 4042 W POLK ST 1623 S LAWNDALE AVE 1421 S TRUMBULL AVE 1649 S LAWNDALE AVE 1313 S CENTRAL PARK AVE 1601 S RIDGEWAY AVE 3155 W OGDEN AVE 1648 S DRAKE AVE 4228 W TAYLOR ST 1634 S LAWNDALE AVE 4114 W ROOSEVELT RD 1353 S KOMENSKY AVE 1603 S CENTRAL PARK AVE 4035 W FIFTH AVE 4216 S KEELER AVE 4214 W FIFTH AVE | Owned by City | RS-3 RT-4 RT-4 RT-4 RT-4 B3-2 B3-2 RT-4 M1-2 RT-4 C1-2 RT-4 B3-2 RT-4 RT-4 RT-4 | 24 WEST GARFIELD PARK 24 NORTH LAWNDALE 24 NORTH LAWNDALE 24 RORTH LAWNDALE 24 RORTH LAWNDALE 24 NORTH LAWNDALE 24 NORTH LAWNDALE 24 NORTH LAWNDALE 24 WEST GARFIELD PARK 24 NORTH LAWNDALE 24 WEST GARFIELD PARK 24 NORTH LAWNDALE 24 WEST GARFIELD PARK 24 WEST GARFIELD PARK 24 AUSTIN | Partially Verified Unverified Unverified Partially Verified Partially Verified Unverified Unverified Unverified Unverified Unverified Unverified Unverified Partially Verified Partially Verified Unverified Unverified Unverified | 2/8/1982 - - - - - - 2/18/1986 - 6/8/1987 - - - - - - - - - - - - - - - - - - - |
| 16-13-320-007-0000 16-23-106-020-0000 16-23-306-008-0000 16-23-306-008-0000 16-23-306-015-0000 16-23-306-015-0000 16-23-305-015-0000 16-23-305-015-0000 16-23-305-041-0000 16-23-305-041-0000 16-23-400-063-0000 16-15-416-022-0000 16-15-427-036-0000 16-22-215-018-0000 16-22-215-018-0000 16-22-203-036-0000 16-15-412-010-0000 16-15-412-010-0000 16-15-404-038-0000 16-15-404-038-0000 | 1245 S MILLARD AVE 4042 W POLK ST 1623 S LAWNDALE AVE 1421 S TRUMBULL AVE 1413 S CENTRAL PARK AVE 1601 S RIDGEWAY AVE 3155 W OGDEN AVE 1648 S DRAKE AVE 4228 W TAYLOR ST 1634 S LAWNDALE AVE 4114 W ROOSEVELT RD 1353 S KOMENSKY AVE 1603 S CENTRAL PARK AVE 4035 W FIFTH AVE 4214 W FIFTH AVE 4216 W FIFTH AVE 4706 W FIFTH AVE | Owned by City | RS-3 RT-4 RT-4 RT-4 RT-4 B3-2 B3-2 RT-4 M1-2 RT-4 C1-2 RT-4 B3-2 RT-4 RT-4 | 24 WEST GARFIELD PARK 24 NORTH LAWNDALE 24 NORTH LAWNDALE 24 NORTH LAWNDALE 24 EAST GARFIELD PARK 24 NORTH LAWNDALE 24 NORTH LAWNDALE 24 NORTH LAWNDALE 24 WEST GARFIELD PARK 24 NORTH LAWNDALE 24 WEST GARFIELD PARK 24 NORTH LAWNDALE 24 WEST GARFIELD PARK 24 WEST GARFIELD PARK | Partially Verified Partially Verified Unverified - Partially Verified Unverified - Partially Verified - Partially Verified - Unverified - Unverified - Partially Verified Unverified - Partially Verified Unverified - Partially Verified Unverified - Partially Verified Partially Verified Partially Verified Partially Verified | 2/8/1982 - - - - - - 2/18/1986 - 6/8/1987 - - - - - - - - - - - - - - - - - - - |
| 16-13-320-007-0000 16-23-106-020-0000 16-13-413-028-0000 16-23-306-008-0000 16-23-310-0000 16-23-306-015-0000 16-13-305-041-0000 16-23-305-041-0000 16-23-305-041-0000 16-23-400-063-0000 16-15-416-022-0000 16-15-416-022-0000 16-23-305-032-0000 16-15-412-010-0000 16-23-400-001-0000 16-23-400-001-0000 16-15-412-010-0000 16-15-412-013-0000 16-15-13-13-035-0000 16-15-13-13-035-0000 16-15-1312-035-0000 16-15-1312-035-0000 | 1245 S MILLARD AVE 4042 W POLK ST 1623 S LAWNDALE AVE 1421 S TRUMBULL AVE 1649 S LAWNDALE AVE 135 S CENTRAL PARK AVE 1315 S CONTRAL PARK AVE 4015 S N OGDEN AVE 4228 W TAYLOR ST 1634 S LAWNDALE AVE 4114 W RODSEVELT RD 1353 S KOMENSKY AVE 1603 S CENTRAL PARK AVE 4035 W FIFTH AVE 1246 S KEELER AVE 4214 W FIFTH AVE 4716 W FIFTH AVE 4716 W FIFTH AVE 814 S PULSSKI RD | Owned by City | RS-3 RT-4 RT-4 RT-4 RT-4 B3-2 B3-2 RT-4 M1-2 RT-4 C1-2 RT-4 B3-2 RT-4 RT-4 RT-4 RT-4 M1-2 B3-2 | 24 WEST GARFIELD PARK 24 NORTH LAWNDALE 24 NORTH LAWNDALE 24 NORTH LAWNDALE 24 FAST GARFIELD PARK 24 NORTH LAWNDALE 24 WEST GARFIELD PARK 24 NORTH LAWNDALE 24 NORTH LAWNDALE 24 NORTH LAWNDALE 24 WEST GARFIELD PARK 24 NORTH LAWNDALE 24 WEST GARFIELD PARK 24 NORTH LAWNDALE 24 WEST GARFIELD PARK 24 AUSTIN 24 WEST GARFIELD PARK 24 AUSTIN 24 WEST GARFIELD PARK 24 WEST GARFIELD PARK | Partially Verified Partially Verified Unverified - Partially Verified Partially Verified Unverified - Partially Verified - Partially Verified - Unverified - Unverified - Unverified - Partially Verified - Partially Verified Unverified - Unverified - Unverified - Unverified - Unverified - Partially Verified - Partially Verified - Partially Verified - Partially Verified - Unverified - Unverified - Unverified - Unverified - Unverified - | 2/8/1982 - - - - - - 2/18/1986 - 6/8/1987 - - - - - - - - - - - - - - - - - - - |
| 16-13-320-007-0000 16-23-106-020-0000 16-13-413-028-0000 16-23-306-008-0000 16-23-306-008-0000 16-23-306-015-0000 16-13-404-005-0000 16-23-305-041-0000 16-23-305-041-0000 16-23-400-063-0000 16-15-416-022-0000 16-15-427-036-0000 16-15-427-036-0000 16-15-427-036-0000 16-15-412-010-0000 16-15-412-010-0000 16-15-412-010-0000 16-15-412-010-0000 16-15-412-010-0000 16-15-412-010-0000 16-15-412-010-0000 16-15-412-010-0000 16-15-412-010-0000 16-15-412-010-0000 16-15-412-010-0000 16-15-412-010-0000 16-15-412-010-0000 16-15-412-010-0000 16-15-412-010-0000 16-15-412-010-0000 16-15-412-010-0000 16-15-412-010-0000 16-15-412-010-0000 16-15-412-010-0000 | 1245 S MILLARD AVE 4042 W POLK ST 1623 S LAWNDALE AVE 1421 S TRUMBULL AVE 1649 S LAWNDALE AVE 713 S CENTRAL PARK AVE 1601 S RIDGEWAY AVE 3155 W OGDEN AVE 1648 S DRAKE AVE 4228 W TAYLOR ST 1634 S LAWNDALE AVE 4114 W ROOSEVELT RD 1353 S KOMENSKY AVE 1603 S CENTRAL PARK AVE 4035 W FIFTH AVE 1246 S KEELER AVE 4214 W FIFTH AVE 4706 W FIFTH AVE 4145 PULASKI RD 1618 S RIDGEWAY AVE | Owned by City | RS-3 RT-4 RT-4 RT-4 RT-4 B3-2 B3-2 RT-4 C1-2 RT-4 B3-2 RT-4 B3-2 RT-4 RT-4 M1-2 B3-2 RT-4 | 24 WEST GARFIELD PARK 24 NORTH LAWNDALE 24 NORTH LAWNDALE 24 NORTH LAWNDALE 24 EAST GARFIELD PARK 24 NORTH LAWNDALE 24 WEST GARFIELD PARK 24 NORTH LAWNDALE 24 WEST GARFIELD PARK 24 AUSTIN 24 WEST GARFIELD PARK 24 NORTH LAWNDALE 24 WEST GARFIELD PARK 24 NORTH LAWNDALE 24 WEST GARFIELD PARK 24 NORTH LAWNDALE 24 EAST GARFIELD PARK 24 NORTH LAWNDALE | Partially Verified Partially Verified Unverified Partially Verified Unverified Partially Verified Unverified | 2/8/1982 - - - 2/18/1986 - 6/8/1987 - - 8/24/2004 - 10/14/1977 - |
| 16-13-320-007-0000 16-23-106-020-0000 16-13-413-028-0000 16-23-306-008-0000 16-23-306-015-0000 16-13-410-0000 16-13-404-005-0000 16-13-305-041-0000 16-23-305-041-0000 16-23-305-032-0000 16-15-416-022-0000 16-15-427-036-0000 16-15-427-036-0000 16-15-427-036-0000 16-15-427-036-0000 16-15-412-010-0000 16-15-412-010-0000 16-15-412-010-0000 16-15-414-047-0000 16-15-312-035-0000 16-15-312-035-0000 16-15-314-047-0000 16-13-314-047-0000 16-13-312-035-0000 16-13-312-035-0000 16-13-312-035-0000 16-13-312-035-0000 16-13-312-035-0000 16-13-312-035-0000 16-13-312-035-0000 16-13-312-035-0000 16-13-312-035-0000 16-13-312-035-0000 16-13-312-035-0000 16-13-312-035-0000 16-13-312-035-0000 16-13-312-035-0000 16-13-312-035-0000 16-13-312-035-0000 | 1245 S MILLARD AVE 4042 W POLK ST 1623 S LAWNDALE AVE 1421 S TRUMBULL AVE 1649 S LAWNDALE AVE 1610 S RIDGEWAY AVE 1355 W OGDEN AVE 1668 S PORAKE AVE 4228 W TAYLOR ST 1634 S LAWNDALE AVE 4114 W ROOSEVELT RD 1353 S KOMENSKY AVE 1603 S CENTRAL PARK AVE 4035 W FIFTH AVE 1246 S KEELER AVE 4214 W FIFTH AVE 4706 W FIFTH AVE 1361 S ROMENSKY AVE 1561 S KEELER AVE 1214 S REGEWAY AVE 1501 W FIFTH AVE 1501 S REGEWAY AVE 1501 W LEXINGTON ST 1505 M POLK ST 1505 S TRUMBULL AVE | Owned by City | RS-3 RT-4 RT-4 RT-4 RT-4 B3-2 B3-2 RT-4 C1-2 RT-4 B3-2 RT-4 RT-4 M1-2 B3-2 RT-4 RT-4 M1-2 B3-2 RT-4 | 24 WEST GARFIELD PARK 24 NORTH LAWNDALE 24 WEST GARFIELD PARK 24 NORTH LAWNDALE 24 WEST GARFIELD PARK 24 NORTH LAWNDALE 24 EAST GARFIELD PARK 24 NORTH LAWNDALE 24 EAST GARFIELD PARK 24 WEST GARFIELD PARK 24 NORTH LAWNDALE 24 EAST GARFIELD PARK 24 NORTH LAWNDALE | Partially Verified Partially Verified Partially Verified Partially Verified Unverified Partially Verified Partially Verified Unverified Unverified Unverified Partially Verified Unverified Unverified Unverified Unverified Unverified Unverified Unverified Unverified Unverified Partially Verified Unverified Partially Verified Unverified Unverified Partially Verified Partially Verified | 2/8/1982 - - - 2/18/1986 - 6/8/1987 - - 8/24/2004 - 10/14/1977 - |
| 16-13-320-007-0000 16-23-106-020-0000 16-23-106-020-0000 16-23-306-008-0000 16-23-306-008-0000 16-23-306-015-0000 16-23-305-015-0000 16-23-305-041-0000 16-23-305-041-0000 16-23-400-063-0000 16-15-416-022-0000 16-15-416-022-0000 16-15-427-036-0000 16-15-427-036-0000 16-15-412-010-0000 16-15-412-010-0000 16-15-412-010-0000 16-15-414-047-0000 16-15-414-047-0000 16-13-414-047-0000 16-13-414-07-0000 16-13-417-015-0000 16-13-32-00000 16-14-408-022-0000 16-15-1417-015-0000 | 1245 S MILLARD AVE 4042 W POLK ST 1623 S LAWNDALE AVE 1621 S TRUMBULL AVE 1649 S LAWNDALE AVE 1733 S CENTRAL PARK AVE 1601 S RIDGEWAY AVE 3155 W OGDEN AVE 1648 S DRAKE AVE 4228 W TAYLOR ST 1634 S LAWNDALE AVE 4114 W ROOSEVELT RD 1353 S KOMENSKY AVE 1603 S CENTRAL PARK AVE 4035 W FIFTH AVE 1246 S KEELER AVE 4214 W FIFTH AVE 4706 W FIFTH AVE 814 S PULASKI RD 1618 S RIDGEWAY AVE 3501 W LEXINGTON ST 3956 W POLK ST 1449 S TRUMBULL AVE 3908 W GRENSHAW ST | Owned by City | RS-3 RT-4 RT-4 RT-4 RT-4 B3-2 B3-2 RT-4 C1-2 RT-4 B3-2 RT-4 RT-4 RT-4 RT-4 RT-4 RT-4 RT-4 RT-4 | 24 WEST GARFIELD PARK 24 NORTH LAWNDALE 24 NORTH LAWNDALE 24 NORTH LAWNDALE 24 EAST GARFIELD PARK 24 NORTH LAWNDALE 24 WEST GARFIELD PARK 24 NORTH LAWNDALE 24 WEST GARFIELD PARK 24 NORTH LAWNDALE 24 WEST GARFIELD PARK 24 AUSTIN 24 WEST GARFIELD PARK 24 NORTH LAWNDALE 24 RAST GARFIELD PARK 25 CARFIELD PARK 26 NORTH LAWNDALE 26 TARFIELD PARK 27 NORTH LAWNDALE 28 CAST GARFIELD PARK 28 NORTH LAWNDALE 29 CAST GARFIELD PARK 24 NORTH LAWNDALE 24 NORTH LAWNDALE | Partially Verified Partially Verified Onverified Partially Verified Partially Verified Unverified Partially Verified Partially Verified Onverified Unverified Onverified Partially Verified Partially Verified Unverified Unverified Unverified Unverified Onverified Partially Verified Partially Verified Unverified Unverified Unverified Unverified Unverified Unverified Onverified Onverified Onverified Unverified | 2/8/1982 - - 2/18/1986 - 6/8/1987 - 8/24/2004 - 10/14/1977 - - 6/7/1979 - |
| 16-13-320-007-0000 16-23-106-020-0000 16-23-306-008-0000 16-23-306-008-0000 16-23-306-015-0000 16-23-306-015-0000 16-23-305-041-0000 16-23-305-041-0000 16-23-305-032-0000 16-13-416-022-0000 16-13-416-022-0000 16-13-416-022-0000 16-13-417-010-0000 16-23-305-032-0000 16-15-412-010-0000 16-15-412-010-0000 16-15-412-010-0000 16-15-312-035-0000 16-15-312-035-0000 16-15-312-035-0000 16-15-312-035-0000 16-15-312-035-0000 16-15-312-035-0000 16-15-312-035-0000 16-15-312-035-0000 16-15-312-035-0000 16-15-312-035-0000 16-15-312-035-0000 16-15-312-035-0000 16-15-312-035-0000 16-13-312-035-0000 16-14-038-020-0000 16-14-33-044-0000 16-14-323-044-0000 16-12-12-17-015-0000 16-12-12-17-015-0000 16-12-12-17-015-0000 | 1245 S MILLARD AVE 4042 W POLK ST 1623 S LAWNDALE AVE 1421 S TRUMBULL AVE 1649 S LAWNDALE AVE 135 S CENTRAL PARK AVE 1601 S RIDGEWAY AVE 3155 W OGDEN AVE 4228 W TAYLOR ST 1634 S LAWNDALE AVE 4114 W RODSEVELT RD 1353 S KOMENSKY AVE 1603 S CENTRAL PARK AVE 4035 W FIFTH AVE 1246 S KEELER AVE 4214 W FIFTH AVE 4216 W FIFTH AVE 1618 S RIDGEWAY AVE 1618 S RIDGEWAY AVE 1618 S RIDGEWAY AVE 1618 S RIDGEWAY AVE 1619 S RIDGEWAY AVE 16 | Owned by City | RS-3 RT-4 RT-4 RT-4 RT-4 B3-2 B3-2 RT-4 M1-2 RT-4 B3-2 RT-4 RT-4 M1-2 B3-2 RT-4 RT-4 RT-4 RT-4 RT-4 RT-4 RT-4 RT-4 | 24 WEST GARFIELD PARK 24 NORTH LAWNDALE 24 NORTH LAWNDALE 24 NORTH LAWNDALE 24 EAST GARFIELD PARK 24 NORTH LAWNDALE 24 WEST GARFIELD PARK 24 NORTH LAWNDALE 24 WEST GARFIELD PARK 24 AUSTIN 24 WEST GARFIELD PARK 24 AUSTIN 24 WEST GARFIELD PARK 24 NORTH LAWNDALE 24 EAST GARFIELD PARK 24 NORTH LAWNDALE 24 EAST GARFIELD PARK 24 NORTH LAWNDALE 24 EAST GARFIELD PARK 24 NORTH LAWNDALE | Partially Verified Unverified Unverified Partially Verified Partially Verified Partially Verified Unverified Partially Verified Unverified Unverified Partially Verified Unverified Partially Verified Unverified Partially Verified Partially Verified Partially Verified Partially Verified | 2/8/1982 - - - 2/18/1986 - 6/8/1987 - - 8/24/2004 - 10/14/1977 - |
| 16-13-320-007-0000 16-23-106-020-0000 16-23-306-008-0000 16-23-306-008-0000 16-23-306-015-0000 16-23-306-015-0000 16-23-306-015-0000 16-23-305-041-0000 16-23-305-041-0000 16-23-305-032-0000 16-15-416-022-0000 16-15-427-036-0000 16-15-427-036-0000 16-15-427-036-0000 16-15-427-036-0000 16-15-412-010-0000 16-15-412-010-0000 16-15-412-010-0000 16-15-414-047-0000 16-15-312-035-0000 16-15-312-035-0000 16-15-312-035-0000 16-15-312-035-0000 16-15-312-035-0000 16-15-312-035-0000 16-15-312-035-0000 16-15-312-035-0000 16-15-312-035-0000 16-15-312-035-0000 16-15-312-035-0000 16-13-312-035-0000 16-14-408-022-0000 16-13-312-035-0000 16-14-408-022-0000 16-14-408-022-0000 16-15-14-04-0000 16-22-17-015-0000 16-12-17-015-0000 16-22-17-015-0000 | 1245 S MILLARD AVE 4042 W POLK ST 1623 S LAWNDALE AVE 1621 S TRUMBULL AVE 1649 S LAWNDALE AVE 1601 S RIDGEWAY AVE 1315 S W OGDEN AVE 1601 S RIDGEWAY AVE 1355 W OGDEN AVE 1648 S DRAKE AVE 4228 W TAYLOR ST 1634 S LAWNDALE AVE 4114 W ROOSEVELT RD 1353 S KOMENSKY AVE 1603 S CENTRAL PARK AVE 4035 W FIFTH AVE 1246 S KEELER AVE 4214 W FIFTH AVE 814 S PULASKI RD 1618 S RIDGEWAY AVE 3501 W LEXINGTON ST 3956 W POLK ST 1449 S TRUMBULL AVE 3908 W GRENSHAW ST 14406 W 16TH ST 13517 W 12TH PL | Owned by City | RS-3 RT-4 RT-4 RT-4 RT-4 B3-2 B3-2 RT-4 C1-2 RT-4 B3-2 RT-4 RT-4 M1-2 B3-2 RT-4 RT-4 M1-2 B3-2 RT-4 | 24 WEST GARFIELD PARK 24 NORTH LAWNDALE 24 WEST GARFIELD PARK 24 NORTH LAWNDALE 24 EAST GARFIELD PARK 24 NORTH LAWNDALE | Partially Verified Partially Verified Partially Verified Partially Verified Unverified Partially Verified Partially Verified Unverified Unverified Partially Verified Unverified Partially Verified Unverified Partially Verified Unverified Unverified Unverified Partially Verified Unverified Partially Verified Unverified Unverified Unverified Unverified Unverified Unverified Unverified Unverified Partially Verified Unverified Unverified Unverified Unverified Unverified Unverified | 2/8/1982 - - 2/18/1986 - 6/8/1987 - 8/24/2004 - 10/14/1977 - - 6/7/1979 - |
| 16-13-320-007-0000 16-23-106-020-0000 16-23-306-008-0000 16-23-306-008-0000 16-23-306-015-0000 16-23-306-015-0000 16-23-305-015-0000 16-23-305-041-0000 16-23-305-041-0000 16-23-400-063-0000 16-15-416-022-0000 16-15-416-022-0000 16-15-427-036-0000 16-15-427-036-0000 16-15-421-010-0000 16-15-412-010-0000 16-15-412-010-0000 16-15-414-047-0000 16-15-414-047-0000 16-13-414-047-0000 16-13-413-04-04000 16-13-23-040-0000 16-13-23-040-0000 16-13-23-040-0000 16-13-312-035-0000 16-13-312-035-0000 16-13-312-035-0000 16-13-312-035-0000 16-13-312-035-0000 16-13-312-035-0000 16-13-312-035-0000 16-13-312-035-0000 16-13-312-035-0000 16-13-312-035-0000 16-13-312-035-00000 16-13-312-035-00000 16-13-312-035-00000000 16-13-312-035-0000000000000000000000000000000000 | 1245 S MILLARD AVE 4042 W POLK ST 1623 S LAWNDALE AVE 1421 S TRUMBULL AVE 1649 S LAWNDALE AVE 135 S CENTRAL PARK AVE 1601 S RIDGEWAY AVE 3155 W OGDEN AVE 1355 W OGDEN AVE 1485 S DRAKE AVE 4228 W TAYLOR ST 1634 S LAWNDALE AVE 4114 W ROOSEVELT RD 1353 S KOMENSKY AVE 1603 S CENTRAL PARK AVE 4035 W FIFTH AVE 1246 S KEELER AVE 4214 W FIFTH AVE 4706 W FIFTH AVE 814 S PULASKI RD 1618 S RIDGEWAY AVE 3501 W LEXINGTON ST 3956 W POLK ST 1449 S TRUMBULL AVE 3908 W GRENSHAW ST 4406 W 16TH ST 4406 W 16TH ST 3517 W 12TH PL 1619 S HAMLIN AVE | Owned by City | RS-3 RT-4 RT-4 RT-4 RT-4 B3-2 B3-2 RT-4 C1-2 RT-4 B3-2 RT-4 RT-4 RT-4 RT-4 B3-2 RT-4 RT-4 B3-2 RT-4 RT-4 B3-2 RT-4 RT-4 | 24 WEST GARFIELD PARK 24 NORTH LAWNDALE 24 NORTH LAWNDALE 24 NORTH LAWNDALE 24 EAST GARFIELD PARK 24 NORTH LAWNDALE 24 WEST GARFIELD PARK 24 NORTH LAWNDALE 24 WEST GARFIELD PARK 24 NORTH LAWNDALE 24 WEST GARFIELD PARK 24 NORTH LAWNDALE | Partially Verified Partially Verified Partially Verified Partially Verified Unverified Partially Verified Unverified Unverified Partially Verified Partially Verified Partially Verified Unverified Unverified Unverified Unverified Unverified Unverified Unverified Partially Verified Partially Verified Unverified Partially Verified Partially Verified | 2/8/1982 - 2/18/1986 - 6/8/1987 - 8/24/2004 - 10/14/1977 - 6/7/1979 - |
| 16-13-320-007-0000 16-23-106-020-0000 16-23-306-008-0000 16-23-306-008-0000 16-23-306-015-0000 16-13-410-0000 16-23-305-041-0000 16-23-305-041-0000 16-23-305-041-0000 16-23-400-063-0000 16-15-416-022-0000 16-15-416-022-0000 16-15-412-010-0000 16-23-305-032-0000 16-15-412-010-0000 16-15-414-040-0000 16-23-304-0000 16-15-414-010-0000 16-15-414-010-0000 16-15-414-07-0000 16-13-304-0000 16-13-304-0000 16-13-304-0000 16-13-304-0000 16-13-312-035-0000 16-13-312-035-0000 16-13-312-035-0000 16-13-312-035-0000 16-13-312-035-0000 16-13-312-035-0000 16-13-312-035-0000 16-13-312-035-0000 16-13-312-035-0000 16-13-312-035-0000 16-13-312-035-0000 | 1245 S MILLARD AVE 4042 W POLK ST 1623 S LAWNDALE AVE 1421 S TRUMBULL AVE 1649 S LAWNDALE AVE 1313 S CENTRAL PARK AVE 1601 S RIDGEWAY AVE 3155 W OGDEN AVE 4228 W TAYLOR ST 1634 S LAWNDALE AVE 4114 W RODSEVELT RD 1353 S KOMENSKY AVE 1603 S CENTRAL PARK AVE 4035 W FIFTH AVE 1246 S KEELER AVE 4214 W FIFTH AVE 4216 W FIFTH AVE 1618 S RIDGEWAY AVE 3051 W LEXINGTON ST 3956 W POLK ST 1449 S TRUMBULL AVE 4306 W FIFTH AVE 4406 W IFTH AVE 4514 W FIFTH AVE 4514 W FIFTH AVE 4515 W FIFTH AVE 4516 W FIFTH AVE 4516 W FIFTH AVE 4517 W FIFTH AVE 4518 W FIFTH AVE 4519 W FIFTH AV | Owned by City | RS-3 RT-4 RT-4 RT-4 RT-4 RT-4 B3-2 B3-2 RT-4 M1-2 RT-4 B3-2 RT-4 RT-4 RT-4 RT-4 RT-4 RT-4 RT-4 RT-4 | 24 WEST GARFIELD PARK 24 NORTH LAWNDALE 24 NORTH LAWNDALE 24 NORTH LAWNDALE 24 EAST GARFIELD PARK 24 NORTH LAWNDALE 24 WEST GARFIELD PARK 24 NORTH LAWNDALE 24 WEST GARFIELD PARK 24 NORTH LAWNDALE 24 WEST GARFIELD PARK 24 NORTH LAWNDALE 24 EAST GARFIELD PARK 24 NORTH LAWNDALE 24 EAST GARFIELD PARK 24 NORTH LAWNDALE | Partially Verified Unverified Unverified Partially Verified Partially Verified Partially Verified Unverified Partially Verified Partially Verified | 2/8/1982 - 2/18/1986 - 6/8/1987 - 8/24/2004 - 10/14/1977 - 6/7/1979 - 1/6/1984 - |
| 16-13-320-007-0000 16-23-106-020-0000 16-13-413-028-0000 16-23-306-008-0000 16-23-306-015-0000 16-13-410-0000 16-13-410-0000 16-13-305-041-0000 16-13-305-041-0000 16-13-410-0000 16-13-410-0000 16-15-410-0000 16-15-410-0000 16-15-410-0000 16-15-410-0000 16-15-410-0000 16-15-410-0000 16-15-410-0000 16-15-410-0000 16-15-410-0000 16-15-410-0000 16-15-410-0000 16-15-312-035-0000 16-15-312-035-0000 16-15-312-035-0000 16-15-312-035-0000 16-15-312-035-0000 16-15-312-035-0000 16-22-310-0000 16-23-310-0000 16-23-310-0000 16-23-300-0000 16-23-300-0000 16-23-300-0000 16-23-3000000 16-23-30000000000000000000000000000000000 | 1245 S MILLARD AVE 4042 W POLK ST 1623 S LAWNDALE AVE 1621 S TRUMBULL AVE 1649 S LAWNDALE AVE 1601 S RIDGEWAY AVE 1315 W OGDEN AVE 1601 S RIDGEWAY AVE 1355 W OGDEN AVE 1648 S DRAKE AVE 4228 W TAYLOR ST 1634 S LAWNDALE AVE 4114 W ROOSEVELT RD 1353 S KOMENSKY AVE 1603 S CENTRAL PARK AVE 4035 W FIFTH AVE 1246 S KEELER AVE 4214 W FIFTH AVE 814 S PULASKI RD 1618 S RIDGEWAY AVE 3501 W LEXINGTON ST 3956 W POLK ST 1449 S TRUMBULL AVE 3908 W GRENSHAW ST 4406 W 16TH ST 3517 W 12TH PL 1619 S HAMLIN AVE 1324 S KEDVALE AVE 801 S KARLOV AVE | Owned by City | RS-3 RT-4 RT-4 RT-4 RT-4 B3-2 B3-2 RT-4 C1-2 RT-4 B3-2 RT-4 RT-4 M1-2 B3-2 RT-4 RT-4 RT-4 RT-4 RT-4 RT-4 RT-4 RT-4 | 24 WEST GARFIELD PARK 24 NORTH LAWNDALE 24 WEST GARFIELD PARK 24 NORTH LAWNDALE 24 WEST GARFIELD PARK 24 NORTH LAWNDALE 24 WEST GARFIELD PARK 24 NORTH LAWNDALE | Partially Verified Unverified Unverified Partially Verified Unverified Partially Verified Unverified Unverified Unverified Unverified Partially Verified Unverified Unverified Partially Verified Unverified Unverified Unverified Unverified Unverified Unverified Unverified Unverified Unverified Partially Verified Unverified Partially Verified Unverified Partially Verified Partially Verified Partially Verified Partially Verified Partially Verified Partially Verified | 2/8/1982 - 2/18/1986 - 6/8/1987 - 8/24/2004 - 10/14/1977 - 6/7/1979 - 1/6/1984 - 6/20/1978 - 9/4/1979 - |
| 16-13-320-007-0000 16-23-106-020-0000 16-23-106-020-0000 16-23-306-008-0000 16-23-306-008-0000 16-23-306-015-0000 16-23-305-015-0000 16-23-305-015-0000 16-23-305-041-0000 16-23-400-063-0000 16-15-416-022-0000 16-15-416-022-0000 16-15-427-036-0000 16-15-427-036-0000 16-15-427-036-0000 16-15-412-010-0000 16-15-412-010-0000 16-15-414-047-0000 16-15-414-047-0000 16-13-414-047-0000 16-13-414-047-0000 16-13-414-047-0000 16-13-414-047-0000 16-13-312-035-0000 16-13-312-035-0000 16-13-312-035-0000 16-13-312-035-0000 16-13-312-035-0000 16-13-312-035-0000 16-13-312-035-0000 16-13-312-035-0000 16-13-312-035-0000 16-13-312-035-0000 16-13-312-035-0000 16-13-312-035-0000 16-13-312-035-0000 16-13-312-035-00000 16-13-312-035-0000 16-13-312-035-0000 16-13-312-035-0000 16-23-304-00000 16-23-304-00000 16-23-304-000000 16-23-304-00000000000000000000000000000000 | 1245 S MILLARD AVE 4042 W POLK ST 1623 S LAWNDALE AVE 1421 S TRUMBULL AVE 1649 S LAWNDALE AVE 135 S CENTRAL PARK AVE 1601 S RIDGEWAY AVE 3155 W OGDEN AVE 1355 W OGDEN AVE 1484 S DRAKE AVE 4228 W TAYLOR ST 1634 S LAWNDALE AVE 4114 W ROOSEVELT RD 1333 S KOMENSKY AVE 1603 S CENTRAL PARK AVE 4035 W FIFTH AVE 1246 S KEELER AVE 4214 W FIFTH AVE 4216 S FULLSKI RD 1618 S RIDGEWAY AVE 3501 W LEXINGTON ST 3956 W POLK ST 1449 S TRUMBULL AVE 3908 W GRENSHAW ST 4406 W 16TH ST 3517 W 12TH PL 1619 S HAMLIN AVE 1324 S KEDVALE AVE 801 S KARLOV AVE | Owned by City | RS-3 RT-4 RT-4 RT-4 RT-4 RT-2 B3-2 RT-4 M1-2 RT-4 C1-2 RT-4 B3-2 RT-4 RT-4 RT-4 RT-4 RT-4 B3-2 RT-4 RT-4 RT-4 RT-4 RT-4 RT-4 RT-4 RT-4 | 24 WEST GARFIELD PARK 24 NORTH LAWNDALE 24 NORTH LAWNDALE 24 NORTH LAWNDALE 24 EAST GARFIELD PARK 24 NORTH LAWNDALE 24 WEST GARFIELD PARK 24 NORTH LAWNDALE 24 WEST GARFIELD PARK 24 NORTH LAWNDALE 24 WEST GARFIELD PARK 24 NORTH LAWNDALE 24 WEST GARFIELD PARK 24 WEST GARFIELD PARK 24 NORTH LAWNDALE 24 NORTH LAWNDALE 24 NORTH LAWNDALE 24 NORTH LAWNDALE | Partially Verified Partially Verified Partially Verified Partially Verified Unverified Partially Verified Unverified Unverified Unverified Unverified Unverified Unverified Unverified Partially Verified Unverified Partially Verified | 2/8/1982 - 2/18/1986 - 6/8/1987 - 8/24/2004 - 10/14/1977 - 6/7/1979 - 1/6/1984 - |
| 16-13-320-007-0000 16-23-106-020-0000 16-23-3106-020-0000 16-23-306-008-0000 16-23-306-008-0000 16-23-306-015-0000 16-13-404-005-0000 16-23-305-041-0000 16-23-305-041-0000 16-23-305-032-0000 16-15-416-022-0000 16-15-417-036-0000 16-15-417-036-0000 16-15-417-036-0000 16-15-417-036-0000 16-15-417-036-0000 16-15-417-036-0000 16-15-417-036-0000 16-15-417-036-0000 16-15-417-036-0000 16-15-417-036-0000 16-15-312-035-0000 16-15-312-035-0000 16-15-312-035-0000 16-15-312-035-0000 16-15-312-035-0000 16-15-312-035-0000 16-15-312-035-0000 16-15-312-035-0000 16-15-312-035-0000 16-15-312-035-0000 16-15-312-035-0000 16-15-312-035-0000 16-15-312-035-0000 16-15-312-035-0000 16-15-312-035-0000 16-15-312-035-0000 16-15-312-035-0000 16-15-312-035-0000 16-23-105-00000 16-23-105-00000 16-23-105-00000 16-23-105-00000 16-23-105-00000 | 1245 S MILLARD AVE 4042 W POLK ST 1623 S LAWNDALE AVE 1421 S TRUMBULL AVE 1649 S LAWNDALE AVE 135 S CENTRAL PARK AVE 1601 S RIDGEWAY AVE 3155 W OGDEN AVE 4228 W TAYLOR ST 1634 S LAWNDALE AVE 4114 W RODSEVELT RD 1353 S KOMENSKY AVE 1603 S CENTRAL PARK AVE 4035 W FIFTH AVE 1246 S KEELER AVE 4214 W FIFTH AVE 4214 W FIFTH AVE 1563 S RIDGEWAY AVE 1563 S RIDGEWAY AVE 1591 W FISH AVE 1618 S RIDGEWAY AVE 1591 W FISH AVE 1591 S HAMILIN AVE 1592 S KERNSHAW ST 1619 S HAMILIN AVE 1593 S KARLOV AVE 1545 S KARLOV AVE 1245 S KARLOV AVE 1245 S KARLOV AVE | Owned by City | RS-3 RT-4 RT-4 RT-4 RT-4 RT-4 B3-2 RT-4 C1-2 RT-4 B3-2 RT-4 RT-4 RT-4 RT-4 RT-4 RT-4 RT-4 RT-4 | 24 WEST GARFIELD PARK 24 NORTH LAWNDALE 24 NORTH LAWNDALE 24 NORTH LAWNDALE 24 EAST GARFIELD PARK 24 NORTH LAWNDALE 24 WEST GARFIELD PARK 24 NORTH LAWNDALE 24 WEST GARFIELD PARK 24 NORTH LAWNDALE 24 WEST GARFIELD PARK 24 NORTH LAWNDALE 24 EAST GARFIELD PARK 24 NORTH LAWNDALE 24 PAST GARFIELD PARK 24 NORTH LAWNDALE | Partially Verified Unverified Unverified Partially Verified Partially Verified Partially Verified Unverified Partially Verified | 2/8/1982 - 2/18/1986 - 6/8/1987 - 8/24/2004 - 10/14/1977 - 6/7/1979 - 1/6/1984 - 6/20/1978 - 9/4/1979 - |
| 16-13-320-007-0000 16-23-106-020-0000 16-13-413-028-0000 16-23-306-008-0000 16-23-306-015-0000 16-13-410-0000 16-13-404-005-0000 16-13-305-041-0000 16-23-305-041-0000 16-13-410-0000 16-13-410-0000 16-13-410-0000 16-13-410-0000 16-13-410-0000 16-13-410-0000 16-13-410-0000 16-13-410-0000 16-13-410-0000 16-13-410-0000 16-13-410-0000 16-13-410-0000 16-13-410-0000 16-13-410-0000 16-13-410-0000 16-13-410-0000 16-13-410-0000 16-13-410-0000 16-13-410-0000 16-13-410-0000 16-13-410-0000 16-13-410-0000 16-13-410-0000 16-13-410-0000 16-13-310-0000 16-13-310-0000 16-13-310-0000 16-13-310-0000 16-13-310-0000 16-13-310-0000 16-13-310-0000 16-13-310-00000 16-13-310-00000 16-13-310-00000 16-13-310-00000 16-13-310-000000 16-13-310-000000000000000000000000000000 | 1245 S MILLARD AVE 4042 W POLK ST 1623 S LAWNDALE AVE 1621 S TRUMBULL AVE 1649 S LAWNDALE AVE 1601 S RIDGEWAY AVE 1315 W OGDEN AVE 1601 S RIDGEWAY AVE 1355 W OGDEN AVE 1648 S DRAKE AVE 4228 W TAYLOR ST 1634 S LAWNDALE AVE 4114 W ROOSEVELT RD 1353 S KOMENSKY AVE 1603 S CENTRAL PARK AVE 4035 W FIFTH AVE 1246 S KEELER AVE 4214 W FIFTH AVE 814 S PULASKI RD 1618 S RIDGEWAY AVE 3501 W LEXINGTON ST 3956 W POLK ST 1449 S TRUMBULL AVE 3908 W GRENSHAW ST 4406 W 16TH ST 1495 TRUMBULL AVE 3908 W GRENSHAW ST 4406 W 16TH ST 1517 W 12TH PL 1619 S HAMLIN AVE 1324 S KEDVALE AVE 801 S KARLOV AVE 1245 S KARLOV AVE 1215 S LAWNDALE AVE 4714 W FIFTH AVE | Owned by City | RS-3 RT-4 RT-4 RT-4 RT-4 RT-4 B3-2 RT-4 M1-2 RT-4 C1-2 RT-4 B3-2 RT-4 RT-4 M1-2 B3-2 RT-4 RT-4 M1-2 B3-2 RT-4 RT-4 RT-4 RT-4 RT-4 RT-4 RT-4 RT-4 | 24 WEST GARFIELD PARK 24 NORTH LAWNDALE 24 WEST GARFIELD PARK 24 NORTH LAWNDALE 24 WEST GARFIELD PARK 24 NORTH LAWNDALE 24 WEST GARFIELD PARK 24 NORTH LAWNDALE 24 EAST GARFIELD PARK 24 NORTH LAWNDALE | Partially Verified Unverified Unverified Unverified Partially Verified Unverified Partially Verified Unverified Unverified Unverified Unverified Partially Verified Unverified Unverified Unverified Unverified Unverified Unverified Unverified Unverified Unverified Partially Verified Unverified Partially Verified Unverified Partially Verified Unverified Unverified | 2/8/1982 - 2/18/1986 - 6/8/1987 - 8/24/2004 - 10/14/1977 - 6/7/1979 - 1/6/1984 - 6/20/1978 - 9/4/1979 - |
| 16-13-320-007-0000 16-23-106-020-0000 16-23-3106-020-0000 16-23-306-008-0000 16-23-306-008-0000 16-23-306-015-0000 16-23-305-041-0000 16-23-305-041-0000 16-23-305-041-0000 16-23-305-041-0000 16-23-305-032-0000 16-15-416-022-0000 16-15-417-010-0000 16-23-305-032-0000 16-15-412-010-0000 16-15-412-010-0000 16-15-412-010-0000 16-15-412-010-0000 16-15-312-035-00000 16-15-404-038-0000 16-15-312-035-00000 16-15-312-035-00000 16-15-312-035-00000 16-15-312-035-00000 16-15-312-035-00000 16-15-404-000000 16-22-212-034-00000 16-22-310-10000000000000000000000000000000 | 1245 S MILLARD AVE 4042 W POLK ST 1623 S LAWNDALE AVE 1421 S TRUMBULL AVE 1649 S LAWNDALE AVE 135 S CENTRAL PARK AVE 1601 S RIDGEWAY AVE 3155 W OGDEN AVE 1355 W OGDEN AVE 1484 S DRAKE AVE 4228 W TAYLOR ST 1634 S LAWNDALE AVE 4114 W ROOSEVELT RD 1333 S KOMENSKY AVE 1603 S CENTRAL PARK AVE 4035 W FIFTH AVE 1246 S KEELER AVE 4214 W FIFTH AVE 4216 S FULASKI RD 1618 S RIDGEWAY AVE 3501 W LEXINGTON ST 3956 W POLK ST 1449 S TRUMBULL AVE 3908 W GRENSHAW ST 4406 W 16TH ST 3517 W 12TH PL 1619 S HAMLIN AVE 1324 S KEDVALE AVE 801 S KARLOV AVE 1245 S KARLOV AVE 1245 S LAWNDALE AVE 4000 W TAYLOR ST | Owned by City | RS-3 RT-4 RT-4 RT-4 RT-4 RT-2 B3-2 B3-2 RT-4 M1-2 RT-4 B3-2 RT-4 RT-4 RT-4 RT-4 RT-4 RT-4 B3-2 RT-4 RT-4 RT-4 RT-4 B3-1 RT-4 RT-4 RT-4 RT-4 RT-4 RT-4 RT-4 RT-4 | 24 WEST GARFIELD PARK 24 NORTH LAWNDALE 24 NORTH LAWNDALE 24 NORTH LAWNDALE 24 EAST GARFIELD PARK 24 NORTH LAWNDALE 24 WEST GARFIELD PARK 24 NORTH LAWNDALE 25 NORTH LAWNDALE 26 NORTH LAWNDALE 26 NORTH LAWNDALE 27 NORTH LAWNDALE 27 NORTH LAWNDALE 27 NORTH LAWNDALE 28 NOR | Partially Verified Unverified Unverified Unverified Unverified Unverified Partially Verified Unverified Unverified Unverified Unverified Unverified | 2/8/1982 - 2/18/1986 - 6/8/1987 - 8/24/2004 - 10/14/1977 - 6/7/1979 - 1/6/1984 - 6/20/1978 - 9/4/1979 - |
| 16-13-320-007-0000 16-23-106-020-0000 16-13-413-028-0000 16-23-306-008-0000 16-23-306-008-0000 16-23-306-015-0000 16-13-404-005-0000 16-13-404-005-0000 16-13-416-022-0000 16-15-417-0000 16-15-417-018-0000 16-15-417-018-0000 16-15-418-018-0000 16-15-418-018-0000 16-15-418-018-0000 16-15-418-018-0000 16-15-418-018-0000 16-15-418-018-0000 16-15-418-018-0000 16-15-418-018-0000 16-15-418-018-0000 16-15-418-018-0000 16-15-418-018-0000 16-15-418-018-0000 16-15-418-018-0000 16-15-418-018-0000 16-15-418-018-0000 16-15-418-018-0000 16-15-418-018-0000 16-15-418-018-0000 16-15-418-018-0000 16-15-418-018-0000 16-15-418-018-0000 16-15-418-018-0000 16-15-418-018-0000 16-15-418-018-0000 16-15-418-018-0000 16-15-418-018-0000 16-15-418-018-0000 16-15-418-018-0000 16-15-418-018-0000 16-15-418-018-0000 16-15-418-018-0000 | 1245 S MILLARD AVE 4042 W POLK ST 1623 S LAWNDALE AVE 1421 S TRUMBULL AVE 1649 S LAWNDALE AVE 1713 S CENTRAL PARK AVE 1601 S RIDGEWAY AVE 1355 W OGDEN AVE 1648 S DRAKE AVE 4228 W TAYLOR ST 1634 S LAWNDALE AVE 4114 W ROOSEVELT RD 1353 S KOMENSKY AVE 1603 S CENTRAL PARK AVE 4035 W FIFTH AVE 4214 W FIFTH AVE 4706 W FIFTH AVE 4716 W FIFTH AVE 1501 S LENTRAL PARK ST 1618 S RIDGEWAY AVE 1501 W LEXINGTON ST 1505 W FIFTH AVE 1501 W LEXINGTON ST 1505 W GRENSHAW ST 1449 S TRUMBULL AVE 1503 W GRENSHAW ST 1406 W 1617 ST 1517 W 12TH PL 1619 S HAMILIN AVE 1324 S KEDVALE AVE 801 S KARLOV AVE 1245 S KARLOV AVE 1245 S KARLOV AVE 1245 S KARLOV AVE 1245 S KARLOV AVE 1240 S W TAYLOR ST 1440 S DIAKE AVE 4714 W FIFTH AVE 4714 W FIFTH AVE 4714 W FIFTH AVE 4700 W TAYLOR ST 1440 S DRAKE AVE | Owned by City | RS-3 RT-4 RT-4 RT-4 RT-4 RT-4 RT-2 B3-2 RT-4 M1-2 RT-4 B3-2 RT-4 RT-4 RT-4 RT-4 RT-4 RT-4 RT-4 RT-4 | 24 WEST GARFIELD PARK 24 NORTH LAWNDALE 24 NORTH LAWNDALE 24 NORTH LAWNDALE 24 EAST GARFIELD PARK 24 NORTH LAWNDALE 24 WEST GARFIELD PARK 24 NORTH LAWNDALE 24 WEST GARFIELD PARK 24 NORTH LAWNDALE 24 WEST GARFIELD PARK 24 NORTH LAWNDALE 24 EAST GARFIELD PARK 24 NORTH LAWNDALE 24 PAST GARFIELD PARK 24 NORTH LAWNDALE 25 NORTH LAWNDALE 26 NORTH LAWNDALE 27 NORTH LAWNDALE 28 NORTH LAWNDALE 29 NORTH LAWNDALE 24 NORTH LAWNDALE 24 NORTH LAWNDALE 24 NORTH LAWNDALE 25 NORTH LAWNDALE 26 NORTH LAWNDALE 27 NORTH LAWNDALE 27 NORTH LAWNDALE 28 NORTH LAWNDALE 29 NORTH LAWNDALE 24 NORTH LAWNDALE | Partially Verified Unverified Unverified Partially Verified Partially Verified Unverified Partially Verified Unverified Partially Verified Partially Verified Unverified Unverified Unverified Unverified Unverified Partially Verified Unverified Unverified Unverified Unverified Unverified Partially Verified Unverified Unverified Unverified Partially Verified | 2/8/1982 - 2/18/1986 - 6/8/1987 - 8/24/2004 - 10/14/1977 - 6/7/1979 - 1/6/1984 - 6/20/1978 - 9/4/1979 - 5/27/1981 - |
| 16-13-320-007-0000 16-23-106-020-0000 16-23-306-008-0000 16-23-306-008-0000 16-23-306-015-0000 16-23-306-015-0000 16-23-305-041-0000 16-23-305-041-0000 16-23-305-041-0000 16-23-305-032-0000 16-15-416-022-0000 16-15-427-036-0000 16-15-427-036-0000 16-15-427-036-0000 16-15-427-036-0000 16-15-427-036-0000 16-15-427-036-0000 16-15-427-036-0000 16-15-427-036-0000 16-15-427-036-0000 16-15-427-036-0000 16-15-427-036-0000 16-15-312-035-0000 16-15-312-035-0000 16-15-312-035-0000 16-23-304-027-0000 16-23-304-027-0000 16-23-304-006-0000 16-23-304-006-0000 16-23-305-009-0000 16-23-105-009000 16-23-105-0090000 16-23-105-0090000 16-23-105-0090000 16-23-105-0090000 16-23-105-0090000 16-23-117-041-00000 16-23-105-0090000 16-23-117-041-00000 16-23-115-041-05-00000 16-23-115-041-05-00000 16-23-115-041-05-00000 16-23-115-041-05-00000 16-23-115-041-05-00000 16-23-115-041-05-00000 16-23-115-041-05-00000 16-23-214-05-00000 16-23-214-05-00000 16-23-214-05-00000 16-23-214-05-00000 16-23-214-05-00000 16-23-214-05-00000 | 1245 S MILLARD AVE 4042 W POLK ST 1623 S LAWNDALE AVE 1621 S TRUMBULL AVE 1649 S LAWNDALE AVE 1601 S RIDGEWAY AVE 1315 SW OGDEN AVE 1601 S RIDGEWAY AVE 1355 W OGDEN AVE 1648 S DRAKE AVE 4228 W TAYLOR ST 1634 S LAWNDALE AVE 4114 W ROOSEVELT RD 1353 S KOMENSKY AVE 1603 S CENTRAL PARK AVE 4035 W FIFTH AVE 1246 S KEELER AVE 4214 W FIFTH AVE 814 S PULASKI RD 1618 S RIDGEWAY AVE 3501 W LEXINGTON ST 3956 W POLK ST 1449 S TRUMBULL AVE 3908 W GRENSHAW ST 4406 W 16TH ST 3517 W 12TH PL 1619 S HAMLIN AVE 1324 S KEDVALE AVE 801 S KARLOV AVE 1245 S KARLOV AVE 1245 S KARLOV AVE 4714 W FIFTH AVE 4000 W TAYLOR ST 1440 S DRAKE AVE 4136 W 16TH ST | Owned by City | RS-3 RT-4 RT-4 RT-4 RT-4 RT-4 B3-2 B3-2 RT-4 M1-2 RT-4 B3-2 RT-4 RT-4 RT-4 RT-4 RT-4 RT-4 RT-4 RT-4 | 24 WEST GARFIELD PARK 24 NORTH LAWNDALE 24 NORTH LAWNDALE 24 NORTH LAWNDALE 24 EAST GARFIELD PARK 24 NORTH LAWNDALE 24 WEST GARFIELD PARK 24 NORTH LAWNDALE 24 WEST GARFIELD PARK 24 NORTH LAWNDALE 24 WEST GARFIELD PARK 24 NORTH LAWNDALE | Partially Verified Unverified Unverified Unverified Partially Verified Unverified Partially Verified Unverified Partially Verified Unverified Partially Verified Unverified Partially Verified Partially Verified Partially Verified Partially Verified Partially Verified Partially Verified | 2/8/1982 - 2/18/1986 - 6/8/1987 - 8/24/2004 - 10/14/1977 - 6/7/1979 - 1/6/1984 - 6/20/1978 - 9/4/1979 - |
| 16-13-320-007-0000 16-23-106-020-0000 16-23-3106-020-0000 16-23-306-008-0000 16-23-306-008-0000 16-23-306-015-0000 16-23-306-015-0000 16-23-305-041-0000 16-23-305-041-0000 16-23-400-063-0000 16-15-416-022-0000 16-15-416-022-0000 16-15-417-018-0000 16-23-400-010-0000 16-15-412-010-0000 16-15-412-010-0000 16-15-412-010-0000 16-15-412-010-0000 16-15-412-010-0000 16-15-412-010-0000 16-15-412-010-0000 16-15-112-013-0000 16-15-112-013-0000 16-15-112-013-0000 16-15-112-013-0000 16-15-112-013-0000 16-15-112-013-0000 16-15-112-013-0000 16-15-112-013-0000 16-13-112-013-0000 16-13-112-013-0000 16-13-112-013-0000 16-13-112-013-0000 16-13-112-013-0000 16-13-112-013-0000 16-13-112-013-0000 16-13-112-013-0000 16-13-112-013-0000 16-13-112-013-0000 16-15-112-013-0000 16-15-112-013-0000 16-15-112-013-0000 16-15-112-013-0000 16-15-112-013-0000 16-15-112-013-0000 16-15-112-013-0000 16-15-112-013-0000 | 1245 S MILLARD AVE 4042 W POLK ST 1623 S LAWNDALE AVE 1421 S TRUMBULL AVE 1649 S LAWNDALE AVE 135 S CONTRAL PARK AVE 1601 S RIDGEWAY AVE 3155 W OGDEN AVE 1355 W OGDEN AVE 1484 S DRAKE AVE 4228 W TAYLOR ST 1634 S LAWNDALE AVE 4114 W ROOSEVELT RD 1333 S KOMENSKY AVE 1603 S CENTRAL PARK AVE 4035 W FIFTH AVE 1246 S KEELER AVE 4214 W FIFTH AVE 4214 W FIFTH AVE 814 S PULASKI RD 1618 S RIDGEWAY AVE 3501 W LEXINGTON ST 3956 W POLK ST 1449 S TRUMBULL AVE 3908 W GRENSHAW ST 4406 W 16TH ST 1349 S TRUMBULL AVE 1349 S TRUMBULL AVE 1349 S TRUMBULL AVE 1349 S TRUMBULL AVE 1361 S KARLOV AVE 1245 S KARLOV AVE 1245 S KARLOV AVE 1245 S LAWNDALE AVE 4000 W TAYLOR ST 1440 S DRAKE AVE 4136 W 16TH ST 1343 S DRAKE AVE 4136 W 16TH ST 1343 S PAKELER AVE | Owned by City | RS-3 RT-4 RT-4 RT-4 RT-4 RT-4 RT-2 B3-2 RT-4 M1-2 RT-4 B3-2 RT-4 RT-4 RT-4 RT-4 RT-4 RT-4 RT-4 RT-4 | 24 WEST GARFIELD PARK 24 NORTH LAWNDALE 24 NORTH LAWNDALE 24 NORTH LAWNDALE 24 EAST GARFIELD PARK 24 NORTH LAWNDALE 24 WEST GARFIELD PARK 24 NORTH LAWNDALE 24 WEST GARFIELD PARK 24 NORTH LAWNDALE 24 WEST GARFIELD PARK 24 NORTH LAWNDALE 24 EAST GARFIELD PARK 24 NORTH LAWNDALE 24 PAST GARFIELD PARK 24 NORTH LAWNDALE 25 NORTH LAWNDALE 26 NORTH LAWNDALE 27 NORTH LAWNDALE 28 NORTH LAWNDALE 29 NORTH LAWNDALE 24 NORTH LAWNDALE 24 NORTH LAWNDALE 24 NORTH LAWNDALE 25 NORTH LAWNDALE 26 NORTH LAWNDALE 27 NORTH LAWNDALE 27 NORTH LAWNDALE 28 NORTH LAWNDALE 29 NORTH LAWNDALE 24 NORTH LAWNDALE | Partially Verified Unverified Unverified Unverified Unverified Unverified Partially Verified Unverified Unverified Unverified Unverified Partially Verified | 2/8/1982 - 2/18/1986 - 6/8/1987 - 8/24/2004 - 10/14/1977 - 6/7/1979 - 1/6/1984 - 6/20/1978 - 9/4/1979 - 5/27/1981 - |
| 16-13-320-007-0000 16-23-106-020-0000 16-23-306-008-0000 16-23-306-008-0000 16-23-306-015-0000 16-23-306-015-0000 16-23-305-041-0000 16-23-305-041-0000 16-23-305-041-0000 16-23-305-032-0000 16-15-416-022-0000 16-15-427-036-0000 16-15-427-036-0000 16-15-427-036-0000 16-15-427-036-0000 16-15-427-036-0000 16-15-427-036-0000 16-15-427-036-0000 16-15-427-036-0000 16-15-427-036-0000 16-15-427-036-0000 16-15-427-036-0000 16-15-312-035-0000 16-15-312-035-0000 16-15-312-035-0000 16-23-304-027-0000 16-23-304-027-0000 16-23-304-006-0000 16-23-304-006-0000 16-23-305-009-0000 16-23-105-009000 16-23-105-0090000 16-23-105-0090000 16-23-105-0090000 16-23-105-0090000 16-23-105-0090000 16-23-117-041-00000 16-23-105-0090000 16-23-117-041-00000 16-23-115-041-05-00000 16-23-115-041-05-00000 16-23-115-041-05-00000 16-23-115-041-05-00000 16-23-115-041-05-00000 16-23-115-041-05-00000 16-23-115-041-05-00000 16-23-214-05-00000 16-23-214-05-00000 16-23-214-05-00000 16-23-214-05-00000 16-23-214-05-00000 16-23-214-05-00000 | 1245 S MILLARD AVE 4042 W POLK ST 1623 S LAWNDALE AVE 1621 S TRUMBULL AVE 1649 S LAWNDALE AVE 1601 S RIDGEWAY AVE 1315 SW OGDEN AVE 1601 S RIDGEWAY AVE 1355 W OGDEN AVE 1648 S DRAKE AVE 4228 W TAYLOR ST 1634 S LAWNDALE AVE 4114 W ROOSEVELT RD 1353 S KOMENSKY AVE 1603 S CENTRAL PARK AVE 4035 W FIFTH AVE 1246 S KEELER AVE 4214 W FIFTH AVE 814 S PULASKI RD 1618 S RIDGEWAY AVE 3501 W LEXINGTON ST 3956 W POLK ST 1449 S TRUMBULL AVE 3908 W GRENSHAW ST 4406 W 16TH ST 3517 W 12TH PL 1619 S HAMLIN AVE 1324 S KEDVALE AVE 801 S KARLOV AVE 1245 S KARLOV AVE 1245 S KARLOV AVE 1215 S LAWNDALE AVE 4000 W TAYLOR ST 1440 S DRAKE AVE 4136 W 16TH ST | Owned by City | RS-3 RT-4 RT-4 RT-4 RT-4 RT-4 RT-2 B3-2 RT-4 M1-2 RT-4 B3-2 RT-4 RT-4 RT-4 RT-4 RT-4 RT-4 RT-4 RT-4 | 24 WEST GARFIELD PARK 24 NORTH LAWNDALE 24 WEST GARFIELD PARK 24 NORTH LAWNDALE | Partially Verified Unverified Unverified Unverified Partially Verified Unverified Partially Verified Unverified Partially Verified Unverified Partially Verified Unverified Partially Verified Partially Verified Partially Verified Partially Verified Partially Verified Partially Verified | 2/8/1982 - 2/18/1986 - 6/8/1987 - 8/24/2004 - 10/14/1977 - 6/7/1979 - 1/6/1984 - 6/20/1978 - 9/4/1979 - 5/27/1981 - |
| 16-13-320-007-0000 16-23-106-020-0000 16-13-413-028-0000 16-23-306-008-0000 16-23-306-008-0000 16-23-306-015-0000 16-13-404-005-0000 16-13-404-005-0000 16-13-410-003-0000 16-15-416-022-0000 16-15-417-00000 16-15-417-00000 16-15-417-00000 16-15-417-0000000 16-15-417-000000 16-15-417-00000000000000000000000000000000000 | 1245 S MILLARD AVE 4042 W POLK ST 1623 S LAWNDALE AVE 1621 S TRUMBULL AVE 1649 S LAWNDALE AVE 1713 S CENTRAL PARK AVE 1601 S RIDGEWAY AVE 1315 W OGDEN AVE 1648 S DRAKE AVE 4228 W TAYLOR ST 1634 S LAWNDALE AVE 4114 W ROOSEVELT RD 1353 S KOMENSKY AVE 1603 S CENTRAL PARK AVE 4035 W FIFTH AVE 4035 W FIFTH AVE 4214 W FIFTH AVE 4706 W FIFTH AVE 4314 S PULASKI RD 1618 S RIDGEWAY AVE 3501 W LEXINGTON ST 3956 W POLK ST 1449 S TRUMBULL AVE 3908 W GRENSHAW ST 4406 W 16TH ST 3517 W 12TH PL 1619 S HAMILIN AVE 801 S KARLOV AVE 1245 S KARLOV AVE 1245 S KARLOV AVE 1245 S KARLOV AVE 4004 W 15TH AVE 4000 W TAYLOR ST 1440 S DRAKE AVE 4136 W 16TH AVE 4000 W TAYLOR ST 1440 S DRAKE AVE 4136 W 16TH ST 1353 S KEELER AVE | Owned by City | RS-3 RT-4 RT-4 RT-4 RT-4 RT-4 RT-2 B3-2 RT-4 M1-2 RT-4 B3-2 RT-4 RT-4 RT-4 RT-4 RT-4 RT-4 RT-4 RT-4 | 24 WEST GARFIELD PARK 24 NORTH LAWNDALE 24 NORTH LAWNDALE 24 NORTH LAWNDALE 24 EAST GARFIELD PARK 24 NORTH LAWNDALE 24 WEST GARFIELD PARK 24 NORTH LAWNDALE 24 WEST GARFIELD PARK 24 NORTH LAWNDALE 24 WEST GARFIELD PARK 24 NORTH LAWNDALE 24 EAST GARFIELD PARK 24 NORTH LAWNDALE 24 PAST GARFIELD PARK 24 NORTH LAWNDALE | Partially Verified Unverified Unverified Partially Verified Partially Verified Unverified Partially Verified Unverified Partially Verified Unverified Partially Verified Unverified Unverified Unverified Unverified Partially Verified Unverified Partially Verified Unverified Partially Verified Unverified Partially Verified Partially Verified Partially Verified Partially Verified Partially Verified Partially Verified Unverified Partially Verified Partially Verified Partially Verified Partially Verified Partially Verified Partially Verified | 2/8/1982 - 2/18/1986 - 6/8/1987 - 8/24/2004 - 10/14/1977 - 6/7/1979 - 1/6/1984 - 6/20/1978 - 9/4/1979 - 5/27/1981 - |
| 16-13-320-007-0000 16-23-106-020-0000 16-23-306-020-0000 16-23-306-008-0000 16-23-306-015-0000 16-23-306-015-0000 16-23-305-041-0000 16-23-305-041-0000 16-23-305-041-0000 16-23-305-032-0000 16-15-416-022-0000 16-15-416-022-0000 16-15-427-036-0000 16-15-427-036-0000 16-15-427-036-0000 16-15-427-036-0000 16-15-427-036-0000 16-15-427-036-0000 16-15-427-036-0000 16-15-427-036-0000 16-15-427-036-0000 16-15-427-036-0000 16-15-427-036-0000 16-15-312-035-0000 16-15-312-035-0000 16-15-312-035-0000 16-23-304-027-0000 16-23-304-027-0000 16-23-304-006-0000 16-23-304-006-0000 16-23-304-006-0000 16-23-3105-009-0000 16-15-418-044-00000 16-23-212-034-00000 16-23-214-056-00000 16-23-214-056-00000 16-23-214-056-00000 16-23-214-056-00000 16-23-214-056-00000 16-23-214-056-00000 16-23-214-056-00000 16-23-214-056-00000 16-23-214-056-00000 16-23-214-056-00000 16-23-214-056-00000 16-23-214-056-00000 16-23-214-056-00000 16-23-214-056-00000 16-23-214-056-00000 16-23-214-056-00000 16-23-214-056-00000 16-23-214-056-00000 16-23-214-056-00000 16-23-214-056-00000 16-23-214-056-00000 16-23-214-056-00000 16-23-214-056-00000 16-23-214-056-00000 16-23-214-056-00000 16-23-214-056-00000 | 1245 S MILLARD AVE 4042 W POLK ST 1623 S LAWNDALE AVE 1621 S TRUMBULL AVE 1641 S TRUMBULL AVE 1649 S LAWNDALE AVE 1601 S RIDGEWAY AVE 1315 W OGDEN AVE 1664 S DRAKE AVE 4228 W TAYLOR ST 1634 S LAWNDALE AVE 4114 W ROOSEVELT RD 1353 S KOMENSKY AVE 1603 S CENTRAL PARK AVE 4035 W FIFTH AVE 1246 S KEELER AVE 4214 W FIFTH AVE 814 S PULASKI RD 1618 S RIDGEWAY AVE 3501 W LEXINGTON ST 3956 W POLK ST 1449 S TRUMBULL AVE 3908 W GRENSHAW ST 4406 W 16TH ST 517 W 12TH PL 1619 S HAMLIN AVE 1324 S KEDVALE AVE 801 S KARLOV AVE 1245 S KARLOV AVE 1255 S LAWNDALE AVE 4000 W TAYLOR ST 1440 S TRUMBULL AVE 4000 W TAYLOR ST 1440 S TRUMBUL AVE 4000 W TAYLOR ST 1440 S TRUMBUL AVE 4000 W TAYLOR ST 1440 S DRAKE AVE 4136 W 16TH ST 1353 S KEELER AVE 1243 S KEELER AVE | Owned by City | RS-3 RT-4 RT-4 RT-4 RT-4 RT-4 RT-4 RT-2 B3-2 RT-4 M1-2 RT-4 RT-4 RT-4 RT-4 RT-4 RT-4 B3-2 RT-4 RT-4 B3-2 RT-4 B3-2 RT-4 B3-2 RT-4 B3-2 RT-4 B3-1 RT-4 RT-4 RT-4 RT-4 RT-4 RT-4 RT-4 RT-4 | 24 WEST GARFIELD PARK 24 NORTH LAWNDALE 24 NORTH LAWNDALE 24 NORTH LAWNDALE 24 EAST GARFIELD PARK 24 NORTH LAWNDALE 24 WEST GARFIELD PARK 24 NORTH LAWNDALE 24 WEST GARFIELD PARK 24 NORTH LAWNDALE 24 WEST GARFIELD PARK 24 NORTH LAWNDALE 24 NORTH L | Partially Verified Partially Verified Partially Verified Partially Verified Unverified Partially Verified Partially Verified Partially Verified Partially Verified Unverified Unverified Partially Verified Partially Verified Partially Verified Unverified Unverified Unverified Partially Verified Partially Verified Partially Verified Unverified Unverified Unverified Unverified Unverified Unverified Partially Verified Partially Verified Unverified | 2/8/1982 - 2/18/1986 - 6/8/1987 - 8/24/2004 - 10/14/1977 - 6/7/1979 - 1/6/1984 - 6/20/1978 - 9/4/1979 - 5/27/1981 - 4/11/1972 - 10/18/1979 - 2/9/1977 - |
| 16-13-320-007-0000 16-23-106-020-0000 16-23-3106-020-0000 16-23-306-008-0000 16-23-306-008-0000 16-23-306-015-0000 16-23-306-015-0000 16-23-305-041-0000 16-23-305-041-0000 16-23-400-063-0000 16-15-416-022-0000 16-15-416-022-0000 16-15-417-010-0000 16-23-305-032-0000 16-15-412-010-0000 16-15-412-010-0000 16-15-412-010-0000 16-15-412-010-0000 16-15-412-010-0000 16-15-312-035-0000 16-15-414-047-0000 16-23-304-0000 16-15-312-035-0000 16-15-312-035-0000 16-15-414-047-0000 16-23-304-0000 16-23-310-0000 16-23-310-0000 16-23-310-0000 16-23-310-0000 16-23-310-0000 16-23-310-0000 16-23-211-010-0000 16-23-212-022-0000 16-23-212-022-0000 16-23-212-022-0000 16-23-212-022-0000 16-23-214-026-0000 16-22-212-022-0000 16-22-212-022-0000 16-22-212-022-0000 16-22-212-022-0000 16-22-212-022-0000 16-22-212-022-0000 16-22-212-022-0000 16-22-212-022-0000 16-22-212-022-0000 16-22-212-00000 16-22-212-00000 16-22-212-00000 | 1245 S MILLARD AVE 4042 W POLK ST 1623 S LAWNDALE AVE 1421 S TRUMBULL AVE 1649 S LAWNDALE AVE 135 S CONTRAL PARK AVE 1601 S RIDGEWAY AVE 3155 W OGDEN AVE 1355 W TANLOR ST 1634 S LAWNDALE AVE 4114 W ROOSEVELT RD 1333 S KOMENSKY AVE 1603 S CENTRAL PARK AVE 4035 W FIFTH AVE 1246 S KEELER AVE 4214 W FIFTH AVE 4706 W FIFTH AVE 1345 S PULASKI RD 1618 S RIDGEWAY AVE 3501 W LEXINGTON ST 3956 W POLK ST 1449 S TRUMBULL AVE 3908 W GRENSHAW ST 4406 W 16TH ST 3517 W 12TH PL 1619 S HAMLIN AVE 1324 S KEDVALE AVE 4015 S KARLOV AVE 1215 S LAWNDALE AVE 4000 W TAYLOR ST 1440 S DRAKE AVE 4136 W 16TH ST 1353 S KEELER AVE 4136 W 16TH ST 1353 S KEELER AVE 4136 W 16TH ST 1353 S KEELER AVE 1222 S KEELER AVE 1232 S KEELER AVE 1232 S KEELER AVE 1232 S KEELER AVE 1233 W FLOURNOY ST 1317 S KARLOV AVE | Owned by City | RS-3 RT-4 RT-4 RT-4 RT-4 RT-4 RT-2 B3-2 RT-4 M1-2 RT-4 B3-2 RT-4 RT-4 RT-4 RT-4 RT-4 RT-4 RT-4 RT-4 | 24 WEST GARFIELD PARK 24 NORTH LAWNDALE 24 WEST GARFIELD PARK 24 NORTH LAWNDALE | Partially Verified Unverified Unverified Unverified Partially Verified Partially Verified Partially Verified Partially Verified Unverified Unverified Unverified Unverified Unverified Unverified Partially Verified Partially Verified Unverified Partially Verified Partially Verified Partially Verified Unverified Partially Verified | 2/8/1982 - 2/18/1986 - 6/8/1987 - 8/24/2004 - 10/14/1977 - 6/7/1979 - 1/6/1984 - 6/20/1978 - 9/4/1979 - 5/27/1981 - 4/11/1972 - 10/18/1979 - 2/9/1977 - |

| | | | | | | . / / |
|------------------------------------------|-------------------------------------------------|------------------------------------|--------------|----------------------------------------|------------------------------------------|-----------------------------------------|
| 16-23-110-028-0000 16-23-104-018-0000 | 1326 S INDEPENDENCE BLVD 3709 W ROOSEVELT RD | Owned by City - Owned by City - | RT-4 B3-2 | 24 NORTH LAWNDALE 24 NORTH LAWNDALE | Partially Verified Partially Verified | 1/14/1988 - 8/23/1977 - |
| 16-23-104-018-0000 | 1343 S KOMENSKY AVE | Owned by City - Owned by City - | RT-4 | 24 NORTH LAWNDALE | Partially Verified | 5/18/1972 - |
| 16-22-206-001-0000 | 4059 W ROOSEVELT RD | Owned by City - | C1-2 | 24 NORTH LAWNDALE | Unverified | |
| 16-23-403-027-0000 | 1612 S HOMAN AVE | Owned by City - | RT-4 | 24 NORTH LAWNDALE | Partially Verified | |
| 16-23-126-032-0000 | 1550 S RIDGEWAY AVE | Owned by City - | RT-4 | 24 NORTH LAWNDALE | Partially Verified | |
| 16-14-323-045-0000 | 3906 W GRENSHAW ST | Owned by City - | RT-4 | 24 NORTH LAWNDALE | Partially Verified | 12/23/1987 - |
| 16-14-328-005-0000 | 1147 S INDEPENDENCE BLVD | Owned by City - | RT-4 | 24 NORTH LAWNDALE | Partially Verified | 10/12/1982 - |
| 16-14-317-015-0000 | 3925 W ARTHINGTON ST | Owned by City - | RT-4 | 24 WEST GARFIELD PARK | Partially Verified | 3/1/1973 - |
| 16-15-412-002-0000 | 4061 W FIFTH AVE | Owned by City - | B1-1 | 24 WEST GARFIELD PARK | Partially Verified | 3/1/1973 - |
| 17-20-103-005-0000 | 1247 W ROOSEVELT RD | Owned by City - | PD 896 | 25 NEAR WEST SIDE | Unverified | |
| 17-30-120-027-0000 | 2590 S BLUE ISLAND AVE | Owned by City - | C1-3 | 25 LOWER WEST SIDE | Unverified | - |
| 17-21-336-010-0000 | 402 W CERMAK RD | Owned by City - | PMD 11 | 25 ARMOUR SQUARE | Unverified | |
| 17-20-324-027-0000 | 2002 S THROOP ST | Owned by City - | RT-4 | 25 LOWER WEST SIDE | Unverified | |
| 17-20-103-006-0000 | 1243 W ROOSEVELT RD | Owned by City - | PD 896 | 25 NEAR WEST SIDE | Unverified | - |
| 17-20-103-010-0000 | 1233 W ROOSEVELT RD | Owned by City - | PD 896 | 25 NEAR WEST SIDE | Unverified | - |
| 17-20-103-012-0000 | 1225 W ROOSEVELT RD | Owned by City - | PD 896 | 25 NEAR WEST SIDE | Unverified | - |
| 17-20-103-013-0000 | 1223 W ROOSEVELT RD | Owned by City - | PD 896 | 25 NEAR WEST SIDE | Unverified | - |
| 17-20-103-014-0000 | 1221 W ROOSEVELT RD | Owned by City - | PD 896 | 25 NEAR WEST SIDE | Unverified | |
| 17-19-414-050-0000 17-20-302-009-0000 | 1934 W CULLERTON ST | Owned by City Y | | 25 LOWER WEST SIDE | Partially Verified Partially Verified | - |
| 17-20-302-009-0000 | 1541 W 17TH ST 2120 S CANAL ST | Owned by City Y Owned by City - | PD 1208 | 25 LOWER WEST SIDE 25 ARMOUR SQUARE | Verified | 6/27/2005 - |
| 17-31-204-037-0000 | 3201 S WOOD ST | Owned by City - | M2-3 | 25 MCKINLEY PARK | Unverified | 0/2//2003 - |
| 17-21-309-016-0000 | 1616 S STEWART AVE | Owned by City - | PMD 11 | 25 NEAR WEST SIDE | Partially Verified | |
| 17-20-103-002-0000 | 1255 W ROOSEVELT RD | Owned by City - | PD 896 | 25 NEAR WEST SIDE | Unverified | _ |
| 17-20-313-001-0000 | 1803 S LOOMIS ST | Owned by City Y | C1-2 | 25 LOWER WEST SIDE | Partially Verified | _ |
| 17-28-104-016-0000 | 2218 S STEWART AVE | Owned by City - | RM-5 | 25 ARMOUR SQUARE | Unverified | |
| 17-21-317-029-0000 | 1903 S CANALPORT AVE | Owned by City - | C1-2 | 25 LOWER WEST SIDE | Unverified | _ |
| 17-21-336-023-0000 | 414 W CERMAK RD | Owned by City - | PMD 11 | 25 ARMOUR SQUARE | Unverified | _ |
| 17-20-103-001-0000 | 1257 W ROOSEVELT RD | Owned by City - | PD 896 | 25 NEAR WEST SIDE | Unverified | _ |
| 17-20-103-003-0000 | 1253 W ROOSEVELT RD | Owned by City - | PD 896 | 25 NEAR WEST SIDE | Unverified | _ |
| 17-20-313-003-0000 | 1809 S LOOMIS ST | Owned by City Y | C1-2 | 25 LOWER WEST SIDE | Partially Verified | |
| 17-30-120-025-0000 | 2594 S BLUE ISLAND AVE | Owned by City - | C1-3 | 25 LOWER WEST SIDE | Unverified | |
| 17-21-336-025-0000 | 412 W CERMAK RD | Owned by City - | PMD 11 | 25 ARMOUR SQUARE | Unverified | |
| 17-20-103-008-0000 | 1239 W ROOSEVELT RD | Owned by City - | PD 896 | 25 NEAR WEST SIDE | Unverified | |
| 17-30-120-028-0000 | 2588 S BLUE ISLAND AVE | Owned by City - | C1-3 | 25 LOWER WEST SIDE | Unverified | |
| 17-20-103-009-0000 | 1237 W ROOSEVELT RD | Owned by City - | PD 896 | 25 NEAR WEST SIDE | Unverified | |
| 17-20-103-007-0000 | 1241 W ROOSEVELT RD | Owned by City - | PD 896 | 25 NEAR WEST SIDE | Unverified | |
| 17-31-204-002-0000 | 3159 S WOOD ST | Owned by City - | M2-3 | 25 MCKINLEY PARK | Unverified | |
| 17-19-412-005-0000 | 1747 W 18TH PL | Owned by City - | RT-4 | 25 LOWER WEST SIDE | Unverified | |
| 17-20-103-011-0000 | 1231 W ROOSEVELT RD | Owned by City - | PD 896 | 25 NEAR WEST SIDE | Unverified | |
| 17-16-313-042-0000 | 848 S DESPLAINES ST | Owned by City - | DS-5 | 25 NEAR WEST SIDE | Unverified | |
| 17-29-308-007-0000 | 3031 S ASHLAND AVE | Owned by City - | PMD 11 | 25 LOWER WEST SIDE | Unverified | |
| 17-30-120-026-0000 | 2592 S BLUE ISLAND AVE | Owned by City - | C1-3 | 25 LOWER WEST SIDE | Unverified | - |
| 17-20-103-004-0000 | 1249 W ROOSEVELT RD | Owned by City - | PD 896 | 25 NEAR WEST SIDE | Partially Verified | |
| 17-20-124-021-0000 | 1412 S BLUE ISLAND AVE | Owned by City - | PD 896 | 25 NEAR WEST SIDE | Unverified | |
| 17-17-410-008-0000 | 1103 W VERNON PARK PL | Owned by City - | RT-4 | 25 NEAR WEST SIDE | Partially Verified | |
| 17-16-239-012-0000 | 520 S WELLS ST | Owned by City - | DX-12 | 25 LOOP | Unverified | |
| 17-20-124-020-0000 | 1249 S BLUE ISLAND AVE | Owned by City - | PD 188 | 25 NEAR WEST SIDE | Partially Verified | - |
| 17-16-239-014-0000 | 520 S WELLS ST | Owned by City - | DX-12 | 25 LOOP | Partially Verified | - |
| 17-16-239-015-0000 | 408 S WELLS ST | Owned by City - | DC-16 | 25 LOOP | Unverified | - |
| 17-16-239-013-0000 | 520 S WELLS ST | Owned by City - | DX-12 | 25 LOOP | Unverified | |
| 17-16-239-011-0000 | 520 S WELLS ST | Owned by City - | DX-12 | 25 LOOP | Partially Verified | |
| 17-30-126-001-0000 | 2423 S HOYNE AVE | Owned by City - | PMD 11 | 25 LOWER WEST SIDE | Partially Verified | |
| 17-17-418-012-0000 | 1079 W POLK ST | Owned by City - | RT-4 | 25 NEAR WEST SIDE | Partially Verified | |
| 13-35-231-025-0000 | 3502 W ARMITAGE AVE | Owned by City - | B3-1 | 26 LOGAN SQUARE | Unverified | |
| 16-02-129-003-0000 | 3732 W GRAND AVE | Owned by City - | C2-1 | 26 HUMBOLDT PARK | Unverified | |
| 16-01-402-011-0000 | 2537 W DIVISION ST 890 N SACRAMENTO BLVD | Owned by City - | B1-1 RS-3 | 26 WEST TOWN | Unverified Unverified | - |
| 16-01-318-009-0000 | | Owned by City - | RS-3 | 26 HUMBOLDT PARK | Verified | 12/5/1994 - |
| 16-02-210-012-0000 16-01-231-037-0000 | 3331 W LE MOYNE ST 2626 W DIVISION ST | Owned by City - Owned by City - | B1-1 | 26 HUMBOLDT PARK 26 WEST TOWN | Unverified | 12/5/1994 - |
| 16-02-408-033-0000 | 1142 N CHRISTIANA AVE | Owned by City - | RS-3 | 26 HUMBOLDT PARK | Unverified | |
| 16-01-402-017-0000 | 2521 W DIVISION ST | Owned by City - | B1-1 | 26 WEST TOWN | Unverified | _ |
| 16-01-413-041-0000 | 1024 N ROCKWELL ST | Owned by City - | RT-4 | 26 WEST TOWN | Verified | 9/27/1991 - |
| 16-03-220-037-0000 | 4306 W KAMERLING AVE | Owned by City - | RS-3 | 26 HUMBOLDT PARK | Unverified | |
| 16-02-408-034-0000 | 1138 N CHRISTIANA AVE | Owned by City - | RS-3 | 26 HUMBOLDT PARK | Unverified | |
| 16-01-402-018-0000 | 2519 W DIVISION ST | Owned by City - | B1-1 | 26 WEST TOWN | Unverified | |
| 17-07-113-010-0000 | 2341 W ERIE ST | Owned by City - | RS-3 | 26 WEST TOWN | Unverified | |
| 13-35-318-004-0000 | 1736 N RIDGEWAY AVE | Owned by City - | RS-3 | 26 HUMBOLDT PARK | Unverified | |
| 16-02-118-038-0000 | 3808 W GRAND AVE | Owned by City - | B3-1 | 26 HUMBOLDT PARK | Unverified | _ |
| 16-01-231-022-0000 | 1222 N ROCKWELL ST | Owned by City - | RS-3 | 26 WEST TOWN | Partially Verified | |
| 13-34-430-003-0000 | 1651 N KEYSTONE AVE | Owned by City - | RS-3 | 26 HUMBOLDT PARK | Unverified | |
| 16-02-105-008-0000 | 3724 W LE MOYNE ST | Owned by City - | RS-3 | 26 HUMBOLDT PARK | Partially Verified | |
| 13-35-320-048-0000 | 1702 N MONTICELLO AVE | Owned by City - | RS-3 | 26 HUMBOLDT PARK | Unverified | |
| 16-11-130-018-0000 | 409 N HAMLIN AVE | Owned by City - | RT-4 | 27 HUMBOLDT PARK | Unverified | |
| 16-11-211-005-0000 | 643 N TRUMBULL AVE | Owned by City - | RS-3 | 27 HUMBOLDT PARK | Unverified | |
| 16-11-214-004-0000 | 647 N SPAULDING AVE | Owned by City - | RS-3 | 27 HUMBOLDT PARK | Unverified | |
| 16-12-416-020-0000 | 2515 W LAKE ST | Owned by City - | PMD 4 | 27 NEAR WEST SIDE | Unverified | - |
| 16-11-210-004-0000 | 647 N ST LOUIS AVE | Owned by City - | RS-3 | 27 HUMBOLDT PARK | Unverified | |
| 16-11-211-023-0000 | 3416 W OHIO ST | Owned by City - | RS-3 | 27 HUMBOLDT PARK | Unverified | |
| 16-12-106-033-0000 | 3138 W FRANKLIN BLVD | Owned by City - | M1-2 | 27 HUMBOLDT PARK | Unverified | |
| 16-11-113-020-0000 | 625 N AVERS AVE | Owned by City - | RS-3 | 27 HUMBOLDT PARK | Unverified | - |
| 16-13-109-024-0000 | 2842 W WILCOX ST | Owned by City - | RT-4 | 27 EAST GARFIELD PARK | Unverified | - |
| 16-12-317-007-0000 | 3140 W MAYPOLE AVE | Owned by City - | C3-1 | 27 EAST GARFIELD PARK | Unverified | - |
| 16-12-317-014-0000 | 3119 W LAKE ST | Owned by City - | C3-1 | 27 EAST GARFIELD PARK | Unverified | |
| 16-02-321-013-0000 | 929 N HAMLIN AVE | Owned by City - | RS-3 | 27 HUMBOLDT PARK | Verified | 10/17/2014 - |
| 17-18-116-005-0000 | 2151 W ADAMS ST | Owned by City - | RM-5 RT-4 | 27 NEAR WEST SIDE | Unverified | 6/7/4004 |
| 16-11-116-005-0000 16-11-210-026-0000 | 645 N LAWNDALE AVE 640 N TRUMBULL AVE | Owned by City - Owned by City - | RI-4 RS-3 | 27 HUMBOLDT PARK 27 HUMBOLDT PARK | Verified Unverified | 6/7/1994 - |
| 16-11-210-026-0000 | 648 N RIDGEWAY AVE | Owned by City - | RS-3 RT-4 | 27 HUMBOLDT PARK 27 HUMBOLDT PARK | Unverified | - |
| 16-11-114-024-0000 | 435 N LAWNDALE AVE | Owned by City - | RT-4 | 27 HUMBOLDT PARK 27 HUMBOLDT PARK | Unverified | - |
| 16-11-132-010-0000 | 442 N LAWNDALE AVE | Owned by City - | RT-4 | 27 HUMBOLDT PARK 27 HUMBOLDT PARK | Verified | 6/6/2003 - |
| 16-11-131-034-0000 | 442 N LAWNDALE AVE 443 N LAWNDALE AVE | Owned by City - | RT-4 | 27 HUMBOLDT PARK 27 HUMBOLDT PARK | Partially Verified | 7/25/1980 - |
| 16-12-109-002-0000 | 3149 W FRANKLIN BLVD | Owned by City - | M1-2 | 27 HUMBOLDT PARK | Unverified | - 1/23/1300 |
| 16-11-121-037-0000 | 504 N HAMLIN AVE | Owned by City - | RT-4 | 27 HUMBOLDT PARK | Partially Verified | 5/11/1982 - |
| 16-11-123-029-0000 | 518 N LAWNDALE AVE | Owned by City - | RT-4 | 27 HUMBOLDT PARK | Partially Verified | 11/2/1985 - |
| 16-11-125-010-0000 | 533 N MONTICELLO AVE | Owned by City - | RM-5 | 27 HUMBOLDT PARK | Unverified | |
| 16-11-124-005-0000 | 3651 W OHIO ST | Owned by City - | RT-4 | 27 HUMBOLDT PARK | Unverified | - |
| 16-11-114-031-0000 | 632 N RIDGEWAY AVE | Owned by City - | RT-4 | 27 HUMBOLDT PARK | Partially Verified | 11/23/1981 - |
| 16-12-106-002-0000 | 543 N KEDZIE AVE | Owned by City - | B3-2 | 27 HUMBOLDT PARK | Unverified | |
| 16-11-113-024-0000 | 617 N AVERS AVE | Owned by City - | RS-3 | 27 HUMBOLDT PARK | Partially Verified | 6/12/1984 - |
| | | | | | | * * * * * * * * * * * * * * * * * * * * |

| 16-12-111-012-0000 | | | | | | |
|--------------------------------------------------------------------------------------------------------------------------------------------------------------------------------------------------------------------------------------------------------------------------------------------------------------------------------------------------------------------------------------------------------------------------------------------------------------------------------------------------------------------------------------------------------------------------------------------------------------------------------------------------------------------------------------------------------------------------------------------------------------------------------------------------------------------------------------------------------------------------------------------------------------------------------------------------------------|---------------------------------------------------------------------------------------------------------------------------------------------------------------------------------------------------------------------------------------------------------------------------------------------------------------------------------------------------------------------------------------------------------------------------------------------------------------------------------------------------------------------------------------------------------------------------------------------------------------------------------------------------------------------------------------------------------------------------------------------------------------------------------------------------------------------------------------------------------------------------------|-----------------------------------------------------------------------------------------------------------------------------------------------------------------------------------------------------------------------------------------------------------------------------------------------------------------------------------------------------------------------------------------------------------------------------------------------------------------------------------------------------------------------------------------------------------------------------------------------------------------------------------------------------------------------------------------------------------------------------------------------------------------------------------------------------------------------------------------------------------------------------------------------------------------------------------------------|-------------------------------------------------------------------------------------------------------------------------------------------------------------------|--------------------------------------------------------------------------------------------------------------------------------------------------------------------------------------------------------------------------------------------------------------------------------------------------------------------------------------------------------------------------------------------------------------------------------------------------------------------------------------------------------------------------------------------------------------------------------------------------------------------------------------------------------------------------------------------------------------------------------------------------------------------------------------------------------------------------------------------------------------------------------------------------------------------------------------------------------------------------------------------------------------------------------------------------------------------------------------------------------------------------------------------------------------------------------------------------------------------------------------------------------------------------------------------------------------------------------------------------------------------------------------------------------------------------------------------------------------------------------------------------------------------------------------------------------------------------------------------------------------------------------------------------------------------------------------------------------------------------------------------------------------------------------------------------------------------------------------------------------------------------------------------------------------------------------------------------------------------------------------------------------------------------------------------------------------------------------------------------------------------------------|------------------------------------------------------------------------------------------------------------------------------------------------------------------------------------------------------------------------------------------------------------------------------------------------------------------------------------------------------------------------------------------------------------------------------------------------------------------------------------------------------------------------------------------------------------------------------------------------------------------------------------------------------------------------------------------------|---------------------------------------------------------------|
| | 426 N WHIPPLE ST | Owned by City - | C1-2 | 27 HUMBOLDT PARK | Unverified | - |
| 16-12-111-015-0000 | 426 N WHIPPLE ST | Owned by City - | C1-2 | 27 HUMBOLDT PARK | Unverified | = = |
| 17-18-102-050-0000 | 2127 W MADISON ST | Owned by City Y | B1-3 | 27 NEAR WEST SIDE | Partially Verified | |
| 17-17-102-019-0000 | 15 S LAFLIN ST | Owned by City Y | C2-2 | 27 NEAR WEST SIDE | Partially Verified | |
| 17-17-102-030-0000 | 1442 W MONROE ST | Owned by City Y | C2-2 | 27 NEAR WEST SIDE | Partially Verified | = = |
| 17-17-102-004-0000 | 1453 W MADISON ST | Owned by City Y | C2-2 | 27 NEAR WEST SIDE | Partially Verified | |
| 16-13-108-004-0000 | 2959 W FIFTH AVE | Owned by City - | C1-2 | 27 EAST GARFIELD PARK | Verified | 4/5/1972 - |
| 16-02-417-047-0000 | 900 N TRUMBULL AVE | Owned by City - | RS-3 | 27 HUMBOLDT PARK | Unverified | |
| 16-12-320-010-0000 | 3007 W LAKE ST | Owned by City - | M1-2 | 27 EAST GARFIELD PARK | Verified | 2/13/2001 - |
| 16-12-421-063-0000 | 2757 W WASHINGTON BLVD | Owned by City - | RT-4 | 27 EAST GARFIELD PARK | Verified | 3/4/1999 - |
| 16-12-323-022-0000 | 2824 W WASHINGTON BLVD | Owned by City - | RT-4 | 27 EAST GARFIELD PARK | Verified | 1/30/1975 - |
| 16-13-202-005-0000 | 2553 W MADISON ST | Owned by City - | C1-2 | 27 NEAR WEST SIDE | Unverified | - |
| 16-12-322-008-0000 | 2833 W LAKE ST | Owned by City - | M1-2 | 27 EAST GARFIELD PARK | Unverified | _ |
| 16-12-322-009-0000 | 123 N FRANCISCO AVE | Owned by City - | RT-4 | 27 EAST GARFIELD PARK | Unverified | |
| 16-12-419-010-0000 | 2557 W MAYPOLE AVE | Owned by City - | M1-1 | 27 NEAR WEST SIDE | Unverified | |
| 16-13-209-010-0000 | 2637 W WILCOX ST | Owned by City - | M1-2 | 27 EAST GARFIELD PARK | Unverified | |
| 16-13-209-017-0000 | 2515 W WILCOX ST | Owned by City - | RM-5 | 27 NEAR WEST SIDE | Unverified | |
| 16-12-312-018-0000 | 3126 W LAKE ST | Owned by City - | M1-3 | 27 EAST GARFIELD PARK | Unverified | |
| 16-12-416-033-0000 | 2552 W MAYPOLE AVE | Owned by City - | PMD 4 | 27 NEAR WEST SIDE | Unverified | |
| 16-12-416-005-0000 | 2561 W LAKE ST | Owned by City - | PMD 4 | 27 NEAR WEST SIDE | Unverified | |
| | 2503 W LAKE ST | Owned by City - | PMD 4 | 27 NEAR WEST SIDE | Unverified | |
| 16-12-416-024-0000 | | | | | | - |
| 16-12-416-039-0000 | 2532 W MAYPOLE AVE 2731 W LAKE ST | Owned by City - | PMD 4 | 27 NEAR WEST SIDE | Unverified | - |
| 16-12-415-010-0000 16-13-216-005-0000 | 2749 W JACKSON BLVD | Owned by City - Owned by City - | M1-2 RT-4 | 27 EAST GARFIELD PARK 27 EAST GARFIELD PARK | Unverified Partially Verified | 8/6/1980 - |
| | | | | | | |
| 16-12-106-035-0000 | 3134 W FRANKLIN BLVD | Owned by city | M1-2 | 27 HUMBOLDT PARK | Partially Verified | 7/20/1982 - |
| 16-11-122-025-0000 | 550 N RIDGEWAY AVE | Owned by City - | RT-4 | 27 HUMBOLDT PARK | Partially Verified | 9/26/1973 - |
| 16-11-115-004-0000 | 631 N RIDGEWAY AVE | Owned by City - | RT-4 | 27 HUMBOLDT PARK | Verified | 10/17/1973 - |
| 16-13-201-001-0000 | 2671 W MADISON ST | Owned by City - | RM-5 | 27 EAST GARFIELD PARK | Partially Verified | 10/22/1998 - |
| 16-11-227-008-0000 | 3401 W FRANKLIN BLVD | Owned by City - | RM-5 | 27 HUMBOLDT PARK | Unverified | - |
| 16-13-209-037-0000 | 2612 W ADAMS ST | Owned by City - | PD 843 | 27 EAST GARFIELD PARK | Unverified | - |
| 16-11-203-008-0000 | 729 N TRUMBULL AVE | Owned by City - | RS-3 | 27 HUMBOLDT PARK | Unverified | - |
| 16-12-416-007-0000 | 2557 W LAKE ST | Owned by City - | PMD 4 | 27 NEAR WEST SIDE | Unverified | - |
| 16-12-416-013-0000 | 2539 W LAKE ST | Owned by City - | PMD 4 | 27 NEAR WEST SIDE | Unverified | - |
| 16-12-416-017-0000 | 2521 W LAKE ST | Owned by City - | PMD 4 | 27 NEAR WEST SIDE | Unverified | - |
| 16-11-207-012-0000 | 718 N KEDZIE AVE | Owned by City Y | RS-3 | 27 HUMBOLDT PARK | Unverified | - |
| 17-07-327-009-0000 | 2023 W WASHINGTON BLVD | Owned by City - | RT-4 | 27 NEAR WEST SIDE | Verified | 7/11/2001 - |
| 17-18-113-029-0000 | 208 S OAKLEY BLVD | Owned by City - | RM-5 | 27 NEAR WEST SIDE | Verified | 6/15/1989 - |
| 16-12-317-004-0000 | 127 N KEDZIE AVE | Owned by City - | C3-1 | 27 EAST GARFIELD PARK | Unverified | |
| 16-11-210-028-0000 | 636 N TRUMBULL AVE | Owned by City - | RS-3 | 27 HUMBOLDT PARK | Unverified | |
| 16-11-116-006-0000 | 643 N LAWNDALE AVE | Owned by City - | RT-4 | 27 HUMBOLDT PARK | Unverified | - |
| 16-11-124-025-0000 | 503 N LAWNDALE AVE | Owned by City - | RT-4 | 27 HUMBOLDT PARK | Unverified | - |
| 16-11-124-024-0000 | 507 N LAWNDALE AVE | Owned by City - | RT-4 | 27 HUMBOLDT PARK | Unverified | _ |
| 16-11-105-004-0000 | 3717 W CHICAGO AVE | Owned by City - | B3-2 | 27 HUMBOLDT PARK | Unverified | _ |
| 16-11-213-014-0000 | 625 N CHRISTIANA AVE | Owned by City - | RS-3 | 27 HUMBOLDT PARK | Unverified | _ |
| 16-11-116-020-0000 | 3654 W OHIO ST | Owned by City - | RT-4 | 27 HUMBOLDT PARK | Unverified | _ |
| 16-11-116-016-0000 | 613 N LAWNDALE AVE | Owned by City - | RT-4 | 27 HUMBOLDT PARK | Unverified | |
| 16-11-115-005-0000 | 629 N RIDGEWAY AVE | Owned by City - | RT-4 | 27 HUMBOLDT PARK | Unverified | |
| 16-12-111-013-0000 | 426 N WHIPPLE ST | Owned by City - | C1-2 | 27 HUMBOLDT PARK | Unverified | |
| 16-12-111-016-0000 | 426 N WHIPPLE ST | Owned by City - | C1-2 | 27 HUMBOLDT PARK | Unverified | |
| 16-12-306-023-0000 | 318 N FRANCISCO AVE | Owned by City - | PMD 4 | 27 EAST GARFIELD PARK | Unverified | |
| 17-07-329-038-0000 | 2214 W MADISON ST | | B1-3 | 27 NEAR WEST SIDE | Partially Verified | |
| | | | | | | - |
| 17-07-327-048-0000 | 49 N HOYNE AVE | Owned by City Y | B3-1 | 27 NEAR WEST SIDE | Partially Verified | - |
| 17-17-102-003-0000 | 1449 W MADISON ST | Owned by City Y | C2-2 | 27 NEAR WEST SIDE | Partially Verified | |
| 17-18-103-024-0000 | 9 S HOYNE AVE | Owned by City - | B1-3 | 27 NEAR WEST SIDE | Verified | 11/20/1989 - |
| 17-05-313-016-0000 | 1247 W CORTEZ ST | Owned by City - | PMD 2 | 27 WEST TOWN | Unverified | - |
| 17-04-415-015-0000 | 1044 N ORLEANS ST | Owned by City Y | RT-4 | 27 NEAR NORTH SIDE | Partially Verified | = = |
| 16-02-403-001-0000 | 3523 W GRAND AVE | Owned by City - | B3-1 | 27 HUMBOLDT PARK | Unverified | - |
| 17-18-113-069-0000 | 2332 W JACKSON BLVD | Owned by City - | RM-5 | 27 NEAR WEST SIDE | Verified | 6/15/1992 - |
| 16-13-201-005-0000 | 2643 W MADISON ST | Owned by City - | RM-5 | 27 EAST GARFIELD PARK | Unverified | = = |
| 16-13-201-007-0000 | 2617 W MADISON ST | Owned by City - | RM-5 | 27 EAST GARFIELD PARK | Unverified | = = |
| 16-12-426-028-0000 | 2632 W MADISON ST | Owned by City - | C2-2 | 27 EAST GARFIELD PARK | Unverified | = = |
| 16-13-103-038-0000 | 2916 W FIFTH AVE | Owned by City - | C1-2 | 27 EAST GARFIELD PARK | Unverified | - |
| 17-17-107-027-0000 | 1434 W ADAMS ST | Owned by City - | PD 103 | 27 NEAR WEST SIDE | Unverified | = = |
| 16-13-201-018-0000 | 2616 W MONROE ST | Owned by City - | RM-5 | 27 EAST GARFIELD PARK | Unverified | |
| 16-12-322-004-0000 | 2849 W LAKE ST | Owned by City - | | | | - |
| 16-13-105-004-0000 | | Owned by City | M1-2 | 27 EAST GARFIELD PARK | Unverified | |
| | 2847 W MADISON ST | Owned by City - | M1-2 C1-2 | | Unverified | |
| 17-07-319-017-0000 | | | | 27 EAST GARFIELD PARK | | |
| | 2847 W MADISON ST | Owned by City - | C1-2 | 27 EAST GARFIELD PARK 27 EAST GARFIELD PARK | Unverified | |
| 17-07-319-017-0000 | 2847 W MADISON ST 2001 W LAKE ST | Owned by City - Owned by City - | C1-2 C1-2 | 27 EAST GARFIELD PARK 27 EAST GARFIELD PARK 27 NEAR WEST SIDE | Unverified Unverified | |
| 17-07-319-017-0000 16-12-427-028-0000 | 2847 W MADISON ST 2001 W LAKE ST 2618 W MADISON ST | Owned by City - Owned by City - Owned by City - | C1-2 C1-2 C2-2 | 27 EAST GARFIELD PARK 27 EAST GARFIELD PARK 27 NEAR WEST SIDE 27 NEAR WEST SIDE | Unverified Unverified Unverified Unverified Unverified | |
| 17-07-319-017-0000 16-12-427-028-0000 16-12-427-054-0000 | 2847 W MADISON ST 2001 W LAKE ST 2618 W MADISON ST 22 N CAMPBELL AVE | Owned by City - Owned by City - Owned by City - Owned by City - | C1-2 C1-2 C2-2 M1-1 | 27 EAST GARFIELD PARK 27 EAST GARFIELD PARK 27 NEAR WEST SIDE 27 NEAR WEST SIDE 27 NEAR WEST SIDE | Unverified Unverified Unverified Unverified | |
| 17-07-319-017-0000 16-12-427-028-0000 16-12-427-054-0000 16-12-427-062-0000 | 2847 W MADISON ST 2001 W LAKE ST 2618 W MADISON ST 22 N CAMPBELL AVE 2547 W WARREN BLVD | Owned by City - | C1-2 C1-2 C2-2 M1-1 RT-4 | 27 EAST GARFIELD PARK 27 EAST GARFIELD PARK 27 NEAR WEST SIDE 27 EAST GARFIELD PARK 27 EAST GARFIELD PARK | Unverified Unverified Unverified Unverified Unverified | |
| 17-07-319-017-0000 16-12-427-028-0000 16-12-427-054-0000 16-12-427-062-0000 16-13-205-027-0000 | 2847 W MADISON ST 2001 W LAKE ST 2618 W MADISON ST 22 N CAMPBELL AVE 2547 W WARREN BLVD 2634 W WILCOX ST 2654 W ADAMS ST 139 N MOZART ST | Owned by City | C1-2 C1-2 C2-2 M1-1 RT-4 M1-2 M1-2 M1-2 | 27 EAST GARFIELD PARK 27 EAST GARFIELD PARK 27 NEAR WEST SIDE 27 EAST GARFIELD PARK | Unverified Unverified Unverified Unverified Unverified Unverified Unverified Unverified | |
| 17-07-319-017-0000 16-12-427-028-0000 16-12-427-054-0000 16-12-427-062-0000 16-13-205-027-0000 16-13-209-021-0000 | 2847 W MADISON ST 2001 W LAKE ST 2618 W MADISON ST 22 N CAMPBELL AVE 2547 W WARREN BLVD 2634 W WILCOX ST 2654 W ADAMS ST | Owned by City - | C1-2 C1-2 C2-2 M1-1 RT-4 M1-2 M1-2 | 27 EAST GARFIELD PARK 27 EAST GARFIELD PARK 27 NEAR WEST SIDE 27 EAST GARFIELD PARK 27 EAST GARFIELD PARK | Unverified Unverified Unverified Unverified Unverified Unverified Unverified | |
| 12-07-319-017-0000 16-12-427-028-0000 16-12-427-054-0000 16-12-427-062-0000 16-13-205-027-0000 16-13-205-027-0000 16-12-323-001-0000 16-12-323-005-0000 16-12-312-019-0000 | 2847 W MADISON ST 2001 W LAKE ST 2618 W MADISON ST 22 N CAMPBELL AVE 2547 W WARREN BLVD 2634 W WILCON ST 2654 W ADLAMS ST 139 N MOZART ST 131 N MOZART ST 3124 W LAKE ST | Owned by City - | C1-2 C1-2 C2-2 M1-1 RT-4 M1-2 M1-2 M1-2 M1-2 RT-4 | 27 EAST GARFIELD PARK 27 EAST GARFIELD PARK 27 NEAR WEST SIDE 27 EAST GARFIELD PARK | Unverified | |
| 17-07-319-017-0000 16-12-427-028-0000 16-12-427-054-0000 16-12-427-062-0000 16-13-205-027-0000 16-13-209-021-0000 16-12-323-001-0000 16-12-323-001-0000 | 2847 W MADISON ST 2001 W LAKE ST 2618 W MADISON ST 22 N CAMPBELL AVE 2547 W WARREN BLVD 2634 W WILCOX ST 2654 W ADAMS ST 139 N MOZART ST 131 N MOZART ST | Owned by City - | C1-2 C1-2 C2-2 M1-1 RT-4 M1-2 M1-2 M1-2 M1-2 | 27 EAST GARFIELD PARK 27 EAST GARFIELD PARK 27 NEAR WEST SIDE 27 NEAR WEST SIDE 27 NEAR WEST SIDE 27 NEAR WEST SIDE 27 EAST GARFIELD PARK | Unverified | |
| 12-07-319-017-0000 16-12-427-028-0000 16-12-427-054-0000 16-12-427-062-0000 16-13-205-027-0000 16-13-205-027-0000 16-12-323-001-0000 16-12-323-005-0000 16-12-312-019-0000 | 2847 W MADISON ST 2001 W LAKE ST 2618 W MADISON ST 22 N CAMPBELL AVE 2547 W WARREN BLVD 2634 W WILCON ST 2654 W ADLAMS ST 139 N MOZART ST 131 N MOZART ST 3124 W LAKE ST | Owned by City - | C1-2 C1-2 C2-2 M1-1 RT-4 M1-2 M1-2 M1-2 M1-2 RT-4 | 27 EAST GARFIELD PARK 27 EAST GARFIELD PARK 27 NEAR WEST SIDE 27 EAST GARFIELD PARK | Unverified | |
| 17-07-319-017-0000 16-12-427-028-0000 16-12-427-054-0000 16-13-205-027-0000 16-13-205-027-0000 16-13-230-021-0000 16-12-323-001-0000 16-12-323-005-0000 16-12-312-036-0000 16-12-312-036-0000 | 2847 W MADISON ST 2001 W LAKE ST 2618 W MADISON ST 22 N CAMPBELL AVE 2547 W WARREN BLVD 2634 W WILCOX ST 2654 W ADAMS ST 139 N MOZART ST 131 N MOZART ST 3124 W LAKE ST 218 N ALBANY AVE | Owned by City | C1-2 C1-2 C2-2 M1-1 RT-4 M1-2 M1-2 M1-2 RT-4 RT-4 | 27 EAST GARFIELD PARK 27 EAST GARFIELD PARK 27 NEAR WEST SIDE 27 NEAR WEST SIDE 27 NEAR WEST SIDE 27 NEAR WEST SIDE 27 EAST GARFIELD PARK | Unverified | |
| 17-07-319-017-0000 16-12-427-028-0000 16-12-427-054-0000 16-13-205-027-0000 16-13-205-027-0000 16-13-235-001-0000 16-12-323-001-0000 16-12-312-019-0000 16-12-312-019-0000 16-13-138-012-0000 | 2847 W MADISON ST 2001 W LAKE ST 2618 W MADISON ST 22 N CAMPBELL AVE 2547 W WARREN BLVD 2634 W WILCOX ST 2654 W ADAMS ST 139 N MOZART ST 131 N MOZART ST 3124 W LAKE ST 218 N ALBANY AVE 2939 W FIFTH AVE | Owned by City - | C1-2 C1-2 C2-2 M1-1 RT-4 M1-2 M1-2 M1-2 M1-2 RT-4 RT-4 | 27 EAST GARFIELD PARK 27 EAST GARFIELD PARK 27 NEAR WEST SIDE 27 EAST GARFIELD PARK | Unverified | |
| 12-07-319-017-0000 16-12-427-028-0000 16-12-427-054-0000 16-12-427-062-0000 16-13-205-027-0000 16-13-329-021-0000 16-12-323-001-0000 16-12-312-019-0000 16-12-312-019-0000 16-13-312-019-0000 16-13-3108-012-0000 16-13-3108-012-0000 | 2847 W MADISON ST 2001 W LAKE ST 2618 W MADISON ST 22 N CAMPBELL AVE 2547 W WARREN BLVD 2634 W WILCON ST 2654 W ADAMS ST 139 N MOZART ST 131 N MOZART ST 3124 W LAKE ST 218 N ALBANY AVE 2393 W FIFTH AVE 2534 W WASHINGTON BLVD | Owned by City - | C1-2 C1-2 C2-2 M1-1 RT-4 M1-2 M1-2 M1-2 RT-4 RT-4 C1-2 M1-1 | 27 EAST GARFIELD PARK 27 EAST GARRIELD PARK 27 NEAR WEST SIDE 27 EAST GARFIELD PARK 27 NEAR WEST SIDE | Unverified | |
| 17-07-319-017-0000 16-12-427-028-0000 16-12-427-054-0000 16-13-205-027-0000 16-13-205-027-0000 16-13-233-001-0000 16-12-323-005-0000 16-12-312-036-0000 16-13-108-012-0000 16-13-108-012-0000 16-13-1108-012-0000 16-13-116-008-0000 | 2847 W MADISON ST 2001 W LAKE ST 2618 W MADISON ST 22 N CAMPBELL AVE 2547 W WARREN BLVD 2634 W WILCOX ST 2654 W ADAMS ST 139 N MOZART ST 131 N MOZART ST 3124 W LAKE ST 218 N ALBANY AVE 2939 W FIFTH AVE 2534 W WASHINGTON BLVD 2943 W ADAMS ST | Owned by City | C1-2 C1-2 C2-2 M1-1 RT-4 M1-2 M1-2 M1-2 RT-4 RT-4 C1-2 M1-1 RT-4 | 27 EAST GARFIELD PARK 27 EAST GARRIELD PARK 27 NEAR WEST SIDE 27 EAST GARFIELD PARK 27 NEAR WEST SIDE 27 EAST GARFIELD PARK | Unverified | |
| 17-07-319-017-0000 16-12-427-028-0000 16-12-427-054-0000 16-13-205-027-0000 16-13-205-027-0000 16-13-325-001-0000 16-12-323-001-0000 16-12-312-019-0000 16-12-312-019-0000 16-12-312-036-0000 16-13-108-012-0000 16-13-108-012-0000 16-13-108-012-0000 16-13-108-01000000000000000000000000000000 | 2847 W MADISON ST 2001 W LAKE ST 2618 W MADISON ST 22 N CAMPBELL AVE 2547 W WARREN BLVD 2634 W WILCOX ST 2654 W ADAMS ST 139 N MOZART ST 131 N MOZART ST 3124 W LAKE ST 218 N ALBANY AVE 2534 W FIFTH AVE 2534 W WASHINGTON BLVD 2943 W ADAMS ST 2536 W MAYPOLE AVE | Owned by City - | C1-2 C1-2 C1-2 C1-2 M1-1 RT-4 M1-2 M1-2 M1-2 M1-2 RT-4 RT-4 C1-2 M1-1 RT-4 PMD 4 | 27 EAST GARFIELD PARK 27 EAST GARFIELD PARK 27 NEAR WEST SIDE 27 EAST GARFIELD PARK 27 NEAR WEST SIDE 27 EAST GARFIELD PARK 27 NEAR WEST SIDE | Unverified | |
| 12-07-319-017-0000 16-12-427-028-0000 16-12-427-054-0000 16-12-427-062-0000 16-13-205-027-0000 16-13-205-027-0000 16-12-323-001-0000 16-12-312-019-0000 16-12-312-019-0000 16-12-312-019-0000 16-13-316-0000 16-13-316-0000 16-13-316-008-0000 16-13-316-008-0000 16-13-316-008-0000 16-12-310-00000 16-12-310-00000 16-12-310-00000000000000000000000000000000 | 2847 W MADISON ST 2001 W LAKE ST 2618 W MADISON ST 22 N CAMPBELL AVE 2547 W WARREN BLVD 2634 W WILCON ST 2654 W ADAMS ST 139 N MOZART ST 131 N MOZART ST 131 N AUGART ST 218 N ALBANY AVE 2939 W FIFTH AVE 2534 W WASHINGTON BLVD 2943 W ADAMS ST 2536 W MAYPOLE AVE 2934 W MADISON ST | Owned by City - | C1-2 C1-2 C2-2 M1-1 RT-4 M1-2 M1-2 M1-2 RT-4 RT-4 RT-4 C1-2 M1-1 RT-4 PMD 4 C1-2 | 27 EAST GARFIELD PARK 27 EAST GARRIELD PARK 27 NEAR WEST SIDE 27 EAST GARRIELD PARK 27 NEAR WEST SIDE 27 EAST GARRIELD PARK 28 NEAR WEST SIDE 27 EAST GARRIELD PARK 28 NEAR WEST SIDE 27 EAST GARRIELD PARK 28 NEAR WEST SIDE 27 EAST GARRIELD PARK | Unverified | 2/18/1986 |
| 17-07-319-017-0000 16-12-427-028-0000 16-12-427-054-0000 16-13-205-027-0000 16-13-205-027-0000 16-13-235-001-0000 16-12-323-001-0000 16-12-323-005-0000 16-12-312-019-0000 16-13-312-036-0000 16-13-3108-012-0000 16-13-316-008-0000 16-12-416-038-0000 16-12-330-035-0000 16-12-330-035-0000 16-12-416-038-0000 16-12-416-038-0000 16-12-416-038-0000 16-12-416-010-0000 | 2847 W MADISON ST 2001 W LAKE ST 2618 W MADISON ST 22 N CAMPBELL AVE 2547 W WARREN BLVD 2634 W WILCOX ST 2654 W ADAMS ST 139 N MOZART ST 131 N MOZART ST 3124 W LAKE ST 218 N ALBANY AVE 2534 W WASHINGTON BLVD 2943 W ADAMS ST 2536 W MAYPOLE AVE 2939 W MADISON ST 2932 W MADISON ST 2932 W MADISON ST 2536 W LAKE ST | Owned by City - | C1-2 C1-2 C2-2 M1-1 RT-4 M1-2 M1-2 M1-2 RT-4 RT-4 RT-4 C1-2 M1-1 RT-4 PMD 4 C1-2 C1-2 | 27 EAST GARFIELD PARK 27 EAST GARRIELD PARK 27 NEAR WEST SIDE 27 EAST GARFIELD PARK 27 NEAR WEST SIDE 27 EAST GARFIELD PARK 27 NEAR GARFIELD PARK 27 EAST GARFIELD PARK | Unverified | |
| 17-07-319-017-0000 16-12-427-028-0000 16-12-427-054-0000 16-13-209-027-0000 16-13-209-027-0000 16-13-239-021-0000 16-12-323-005-0000 16-12-332-005-0000 16-12-312-036-0000 16-13-108-012-0000 16-13-116-008-0000 16-13-116-008-0000 16-13-310-35-0000 16-13-310-35-0000 16-12-310-00000000000000000000000000000000 | 2847 W MADISON ST 2001 W LAKE ST 2618 W MADISON ST 22 N CAMPBELL AVE 2547 W WARREN BLVD 2634 W WILCOX ST 2654 W ADAMS ST 139 N MOZART ST 131 N MOZART ST 3124 W LAKE ST 218 N ALBANY AVE 2939 W FIFTH AVE 2534 W WASHINGTON BLVD 2943 W ADAMS ST 2536 W MAYPOLE AVE 2934 W MADISON ST 2932 W MADISON ST | Owned by City - | C1-2 C1-2 C2-2 M1-1 RT-4 M1-2 M1-2 M1-2 RT-4 RT-4 C1-2 M1-1 RT-4 C1-2 C1-2 C1-2 PMD 4 | 27 EAST GARFIELD PARK 27 EAST GARFIELD PARK 27 NEAR WEST SIDE 27 EAST GARFIELD PARK 27 NEAR WEST SIDE 27 EAST GARFIELD PARK 27 NEAR WEST SIDE 27 EAST GARFIELD PARK 27 NEAR WEST SIDE 27 EAST GARFIELD PARK 27 NEAR WEST SIDE | Unverified | |
| 12-07-319-017-0000 16-12-427-028-0000 16-12-427-054-0000 16-12-427-062-0000 16-13-205-027-0000 16-13-205-027-0000 16-13-233-001-0000 16-12-312-019-0000 16-12-312-019-0000 16-13-316-008-0000 16-13-316-008-0000 16-13-316-008-0000 16-12-330-035-0000 16-12-330-035-0000 16-12-330-035-0000 16-12-330-035-0000 16-12-330-035-0000 16-12-310-00000 16-13-216-008-0000 | 2847 W MADISON ST 2001 W LAKE ST 2618 W MADISON ST 22 N CAMPBELL AVE 2547 W WARREN BLVD 2634 W WILCON ST 2654 W ADAMS ST 139 N MOZART ST 131 N MOZART ST 131 N MOZART ST 218 N ALBANY AVE 2939 W FIFTH AVE 2534 W WASHINGTON BLVD 2943 W ADAMS ST 2536 W MAYPOLE AVE 2934 W MADISON ST 2932 W MADISON ST 2549 W LAKE ST 2541 W JACKSON BLVD | Owned by City - | C1-2 C1-2 C2-2 M1-1 RT-4 M1-2 M1-2 M1-2 RT-4 RT-4 RT-4 C1-2 M1-1 RT-4 PMD 4 C1-2 C1-2 PMD 4 RT-4 | 27 EAST GARFIELD PARK 27 EAST GARRIELD PARK 27 NEAR WEST SIDE 27 EAST GARFIELD PARK 27 NEAR WEST SIDE 27 EAST GARFIELD PARK 27 NEAR WEST SIDE 27 EAST GARFIELD PARK 28 NEAR WEST SIDE 29 EAST GARFIELD PARK 27 EAST GARFIELD PARK 28 NEAR WEST SIDE 29 EAST GARFIELD PARK 27 EAST GARFIELD PARK 28 EAST GARFIELD PARK 29 EAST GARFIELD PARK 21 EAST GARFIELD PARK 21 EAST GARFIELD PARK 22 EAST GARFIELD PARK 23 EAST GARFIELD PARK 24 EAST GARFIELD PARK 25 EAST GARFIELD PARK 26 EAST GARFIELD PARK 27 EAST GARFIELD PARK 28 EAST GARFIELD PARK 29 EAST GARFIELD PARK 21 EAST GARFIELD PARK 21 EAST GARFIELD PARK 21 EAST GARFIELD PARK 22 EAST GARFIELD PARK 23 EAST GARFIELD PARK 24 EAST GARFIELD PARK 25 EAST GARFIELD PARK 26 EAST GARFIELD PARK 27 EAST GARFIELD PARK 27 EAST GARFIELD PARK 28 EAST GARFIELD PARK | Unverified | |
| 12-07-319-017-0000 16-12-427-028-0000 16-12-427-054-0000 16-12-427-062-0000 16-13-205-027-0000 16-13-205-027-0000 16-13-330-0000 16-12-332-001-0000 16-12-312-019-0000 16-12-312-019-0000 16-12-312-019-0000 16-13-116-008-0000 16-12-316-038-0000 16-12-316-038-0000 16-12-316-038-0000 16-12-316-038-0000 16-12-310-038-0000 16-12-310-038-0000 16-12-310-038-0000 16-12-310-038-0000 16-12-316-038-0000 16-13-216-038-0000 16-13-316-038-0000 16-13-316-038-0000 16-13-316-038-0000 | 2847 W MADISON ST 2001 W LAKE ST 2618 W MADISON ST 22 N CAMPBELL AVE 2547 W WARREN BLVD 2634 W WILCON ST 2654 W ADAMS ST 139 N MOZART ST 131 N MOZART ST 131 N MOZART ST 218 N ALBANY AVE 2534 W WASHINGTON BLVD 2534 W WASHINGTON BLVD 2943 W ADAMS ST 2536 W MAYPOLE AVE 2934 W MADISON ST 2536 W LAKE ST 2741 W JACKSON BLVD 2737 W JACKSON BLVD 2737 W JACKSON BLVD | Owned by City | C1-2 C1-2 C2-2 M1-1 RT-4 M1-2 M1-2 M1-2 M1-2 RT-4 C1-2 M1-1 RT-4 PMD 4 C1-2 PMD 4 RT-4 RT-4 RT-4 RT-4 RT-4 RT-4 RT-4 RT- | 27 EAST GARFIELD PARK 27 EAST GARRIELD PARK 27 NEAR WEST SIDE 27 EAST GARFIELD PARK 27 EAST GARFIELD PARK 27 EAST GARFIELD PARK 27 EAST GARFIELD PARK 28 EAST GARFIELD PARK 27 EAST GARFIELD PARK 27 EAST GARFIELD PARK 27 EAST GARFIELD PARK 28 NEAR WEST SIDE 29 EAST GARFIELD PARK 27 NEAR WEST SIDE 27 EAST GARFIELD PARK 27 NEAR WEST SIDE 27 EAST GARFIELD PARK 27 NEAR WEST SIDE 28 EAST GARFIELD PARK 27 NEAR WEST SIDE 27 EAST GARFIELD PARK 27 EAST GARFIELD PARK 27 NEAR WEST SIDE 27 EAST GARFIELD PARK 27 NEAR WEST SIDE 27 EAST GARFIELD PARK 27 NEAR WEST SIDE 28 EAST GARFIELD PARK 27 NEAR FAIFELD PARK 27 NEAR WEST SIDE 28 EAST GARFIELD PARK 27 NEAR GARFIELD PARK 27 EAST GARFIELD PARK | Unverified Verified Partially Verified Verified Verified | |
| 12-07-319-017-0000 16-12-427-028-0000 16-12-427-054-0000 16-12-427-062-0000 16-13-205-027-0000 16-13-205-027-0000 16-13-330-0010000 16-12-332-001-0000 16-12-312-019-0000 16-12-312-019-0000 16-13-316-008-0000 16-13-316-008-0000 16-12-330-035-0000 16-12-330-035-0000 16-12-330-035-0000 16-13-316-008-0000 16-13-316-008-0000 16-13-316-008-0000 16-13-316-008-0000 16-13-316-008-0000 16-13-316-008-0000 16-13-316-008-0000 16-13-316-008-0000 16-13-316-008-0000 16-13-116-008-0000 | 2847 W MADISON ST 2001 W LAKE ST 2618 W MADISON ST 22 N CAMPBELL AVE 2547 W WARREN BLVD 2634 W WILCON ST 2654 W ADAMS ST 139 N MOZART ST 131 N MOZART ST 131 N MOZART ST 218 N ALBANY AVE 2934 W IFITH AVE 2534 W WASHINGTON BLVD 2943 W ADAMS ST 2536 W MAPPOLE AVE 2934 W MADISON ST 2932 W MADISON ST 2932 W MADISON ST 2932 W MADISON ST 2741 W JACKSON BLVD 2737 W JACKSON BLVD 2737 W JACKSON BLVD 3128 W WALNUT ST 639 N TRUMBULL AVE | Owned by City - | C1-2 C1-2 C2-2 M1-1 RT-4 M1-2 M1-2 M1-2 RT-4 RT-4 RT-4 C1-2 M1-1 RT-4 PMD 4 C1-2 C1-2 PMD 4 RT-4 RT-4 RT-4 RT-4 RT-4 RT-4 RT-4 RT- | 27 EAST GARFIELD PARK 27 EAST GARFIELD PARK 27 NEAR WEST SIDE 27 EAST GARFIELD PARK 27 NEAR WEST SIDE 27 EAST GARFIELD PARK 27 NEAR WEST SIDE 27 EAST GARFIELD PARK 27 NEAR WEST SIDE 27 EAST GARFIELD PARK 28 NEAR WEST SIDE 29 EAST GARFIELD PARK 21 EAST GARFIELD PARK 27 EAST GARFIELD PARK 28 NEAR WEST SIDE 29 EAST GARFIELD PARK 27 HUMBOLDT PARK 27 HUMBOLDT PARK 27 HUMBOLDT PARK | Unverified | 2/18/1986 - 12/2/1974 - 2/27/2019 - |
| 17-07-319-017-0000 16-12-427-028-0000 16-12-427-054-0000 16-13-205-027-0000 16-13-205-027-0000 16-13-205-027-0000 16-13-23-001-0000 16-12-323-001-0000 16-12-312-019-0000 16-12-312-019-0000 16-13-108-012-0000 16-13-116-008-0000 16-13-116-008-0000 16-12-310-0000 16-12-310-0000 16-12-310-0000 16-12-310-00000 16-12-310-00000 16-12-310-00000000000000000000000000000000 | 2847 W MADISON ST 2001 W LAKE ST 2618 W MADISON ST 22 N CAMPBELL AVE 2547 W WARREN BLVD 2654 W WILCOX ST 2654 W ADAMS ST 139 N MOZART ST 131 N MOZART ST 3124 W LAKE ST 2118 N LIBANY AVE 2939 W FIFTH AVE 2534 W WASHINGTON BLVD 2943 W ADAMS ST 2536 W MAYPOLE AVE 2934 W MADISON ST 2932 W MADISON ST 2932 W MADISON ST 2534 W LAKE ST 2741 W JACKSON BLVD 2737 W JACKSON BLVD 3128 W WALNUT ST 639 N TRUMBULL AVE 3154 W WALNUT ST | Owned by City | C1-2 C1-2 C2-2 M1-1 RT-4 M1-2 M1-2 M1-2 M1-2 RT-4 RT-4 C1-2 M1-1 RT-4 PMD 4 C1-2 PMD 4 RT-4 RT-4 RT-4 RT-4 RT-4 RT-4 RT-4 RT- | 27 EAST GARFIELD PARK 27 EAST GARRIELD PARK 27 NEAR WEST SIDE 27 EAST GARFIELD PARK 27 NEAR WEST SIDE 27 EAST GARFIELD PARK 27 NEAR WEST SIDE 28 EAST GARFIELD PARK 27 HUMBOLDT PARK 27 HUMBOLDT PARK 27 HAST GARFIELD PARK 28 HAST GARFIELD PARK 29 HAST GARFIELD PARK 21 HAST GARFIELD PARK | Unverified Partially Verified Verified Unverified Unverified Unverified Unverified Unverified Unverified Unverified Unverified | |
| 12-07-319-017-0000 16-12-427-028-0000 16-12-427-054-0000 16-12-427-062-0000 16-13-205-027-0000 16-13-205-027-0000 16-13-33-001-0000 16-12-332-001-0000 16-12-312-019-0000 16-12-312-019-0000 16-13-116-008-0000 16-13-116-008-0000 16-12-310-316-0000 16-12-310-36-0000 16-12-310-308-0000 16-12-310-008-0000 16-12-310-008-0000 16-12-310-008-0000 16-11-310-008-0000 16-11-310-008-0000 16-11-310-008-0000 16-11-310-008-0000 16-11-310-008-0000 16-11-310-008-0000 16-11-310-008-0000 16-11-310-008-0000 | 2847 W MADISON ST 2001 W LAKE ST 2618 W MADISON ST 22 N CAMPBELL AVE 2547 W WARREN BLVD 2634 W WILCOX ST 2654 W ADAMS ST 139 N MOZART ST 131 N MOZART ST 3124 W LAKE ST 218 N ALBANY AVE 2534 W WASHINGTON BLVD 2943 W ADAMS ST 2536 W MAYPOLE AVE 2934 W MADISON ST 2932 W MADISON ST 2932 W MADISON ST 2737 W JACKSON BLVD 2737 W JACKSON BLVD 2737 W JACKSON BLVD 3128 W WALNUT ST 639 N TRUMBULL AVE 3154 W WALNUT ST 639 N TRUMBULL AVE 3154 W WALNUT ST | Owned by City | C1-2 C1-2 C2-2 M1-1 RT-4 M1-2 M1-2 M1-2 RT-4 RT-4 C1-2 M1-1 RT-4 PMD 4 C1-2 C1-2 PMD 4 RT-4 RT-4 RT-4 RT-4 RT-4 RT-4 RT-4 RT- | 27 EAST GARFIELD PARK 27 EAST GARRIELD PARK 27 NEAR WEST SIDE 27 EAST GARFIELD PARK 27 EAST GARFIELD PARK 27 EAST GARFIELD PARK 27 EAST GARFIELD PARK 28 EAST GARFIELD PARK 29 EAST GARFIELD PARK 20 EAST GARFIELD PARK 21 EAST GARFIELD PARK 22 EAST GARFIELD PARK 23 NEAR WEST SIDE 24 EAST GARFIELD PARK 25 NEAR WEST SIDE 26 EAST GARFIELD PARK 27 NEAR WEST SIDE 27 EAST GARFIELD PARK 28 EAST GARFIELD PARK 29 EAST GARFIELD PARK 21 EAST GARFIELD PARK 22 EAST GARFIELD PARK 23 EAST GARFIELD PARK 24 EAST GARFIELD PARK 25 EAST GARFIELD PARK 26 EAST GARFIELD PARK 27 EAST GARFIELD PARK 27 EAST GARFIELD PARK 28 EAST GARFIELD PARK 27 EAST GARFIELD PARK 28 EAST GARFIELD PARK 29 EAST GARFIELD PARK 21 EAST GARFIELD PARK 21 EAST GARFIELD PARK 22 EAST GARFIELD PARK 23 EAST GARFIELD PARK 24 EAST GARFIELD PARK 25 EAST GARFIELD PARK 26 EAST GARFIELD PARK 27 EAST GARFIELD PARK 28 EAST GARFIELD PARK 29 EAST GARFIELD PARK 21 EAST GARFIELD PARK 21 EAST GARFIELD PARK 21 EAST GARFIELD PARK 21 EAST GARFIELD PARK 22 EAST GARFIELD PARK 23 EAST GARFIELD PARK 24 EAST GARFIELD PARK 25 EAST GARFIELD PARK 26 EAST GARFIELD PARK 27 EAST GARFIELD PARK 27 EAST GARFIELD PARK 28 EAST GARFIELD PARK 29 EAST GARFIELD PARK 21 EAST GARFIELD PARK 22 EAST GARFIELD PARK 23 EAST GARFIELD PARK 24 EAST GARFIELD PARK 25 EAST GARFIELD PARK 26 EAST GARFIELD PARK 27 EAST GARFIELD PARK 27 EAST GARFIELD PARK 21 EAST GA | Unverified Partially Verified Partially Verified Partially Verified Unverified | 2/18/1986 - 12/2/1974 - 2/27/2019 - |
| 12-07-319-017-0000 16-12-427-028-0000 16-12-427-054-0000 16-12-427-062-0000 16-13-205-027-0000 16-13-205-027-0000 16-13-332-001-0000 16-12-333-001-0000 16-12-312-019-0000 16-13-312-019-0000 16-13-316-008-0000 16-13-316-008-0000 16-12-319-035-0000 16-12-319-035-0000 16-12-310-035-0000 16-12-310-035-0000 16-12-310-035-0000 16-12-310-035-0000 16-12-310-035-0000 16-13-216-008-0000 16-13-216-008-0000 16-13-216-008-0000 16-13-216-008-0000 16-11-210-06-0000 16-11-210-08-0000 16-11-210-08-00000 16-11-210-08-00000 16-11-210-08-00000 16-11-210-08-00000 16-11-210-08-00000000000000000000000000000 | 2847 W MADISON ST 2001 W LAKE ST 2618 W MADISON ST 22 N CAMPBELL AVE 2547 W WARREN BLVD 2634 W WILCON ST 2654 W ADAMS ST 139 N MOZART ST 131 N MOZART ST 131 N MOZART ST 3124 W LAKE ST 218 N ALBANY AVE 2939 W FIFTH AVE 2534 W WASHINGTON BLVD 2943 W ADAMS ST 2536 W MADISON ST 2932 W MADISON ST 2932 W MADISON ST 2932 W MADISON ST 2549 W LAKE ST 2741 W JACKSON BLVD 2737 W JACKSON BLVD 2737 W JACKSON BLVD 3128 W WALNUT ST 639 N TRUMBULL AVE 3154 W WALNUT ST 63156 W LAKE ST 3156 W LAKE ST | Owned by City - | C1-2 C1-2 C2-2 M1-1 RT-4 M1-2 M1-2 M1-2 RT-4 RT-4 C1-2 M1-1 RT-4 PMD 4 C1-2 C1-2 PMD 4 RT-4 RT-4 RT-4 RT-4 RT-4 RT-4 RT-4 RT- | 27 EAST GARFIELD PARK 27 EAST GARFIELD PARK 27 NEAR WEST SIDE 27 EAST GARFIELD PARK 27 NEAR WEST SIDE 27 EAST GARFIELD PARK 27 NEAR WEST SIDE 27 EAST GARFIELD PARK 27 NEAR WEST SIDE 27 EAST GARFIELD PARK 28 TEAST GARFIELD PARK 29 EAST GARFIELD PARK 21 EAST GARFIELD PARK 27 EAST GARFIELD PARK 28 EAST GARFIELD PARK 29 EAST GARFIELD PARK 21 EAST GARFIELD PARK 21 EAST GARFIELD PARK 22 EAST GARFIELD PARK 23 EAST GARFIELD PARK 24 EAST GARFIELD PARK 26 EAST GARFIELD PARK 27 EAST GARFIELD PARK 28 EAST GARFIELD PARK 29 EAST GARFIELD PARK 21 EAST GARFIELD PARK 21 EAST GARFIELD PARK 22 EAST GARFIELD PARK 23 EAST GARFIELD PARK 24 EAST GARFIELD PARK 25 EAST GARFIELD PARK 26 EAST GARFIELD PARK 27 EAST GARFIELD PARK 28 EAST GARFIELD PARK 28 EAST GARFIELD PARK 29 EAST GARFIELD PARK 20 EAST GARFIELD PARK 21 EAST GARFIELD PARK 22 EAST GARFIELD PARK 23 EAST GARFIELD PARK 24 EAST GARFIELD PARK 25 EAST GARFIELD PARK 26 EAST GARFIELD PARK 27 EAST GARFIELD PARK 28 EAST GARFIELD PARK 29 EAST GARFIELD PARK 21 EAST GARFIELD PARK 21 EAST GARFIELD PARK 21 EAST GARFIELD PARK 21 EAST GARFIELD PARK 22 EAST GARFIELD PARK 23 EAST GARFIELD PARK 24 EAST GARFIELD PARK 25 EAST GARFIELD PARK 26 EAST GARFIELD PARK 27 EAST GARFIELD PARK 28 EAST GARFIELD PARK 29 EAST GARFIELD PARK 21 EAST G | Unverified | 2/18/1986 - 12/2/1974 - 2/27/2019 - |
| 17-07-319-017-0000 16-12-427-028-0000 16-12-427-054-0000 16-13-205-027-0000 16-13-205-027-0000 16-13-205-027-0000 16-13-23-001-0000 16-12-323-001-0000 16-12-312-019-0000 16-12-312-019-0000 16-13-108-012-0000 16-13-116-008-0000 16-13-116-008-0000 16-12-310-00000 16-12-310-00000000000000000000000000000000 | 2847 W MADISON ST 2001 W LAKE ST 2618 W MADISON ST 22 N CAMPBELL AVE 2547 W WARREN BLVD 2634 W WILCOX ST 2654 W ADAMS ST 139 N MOZART ST 131 N MOZART ST 3124 W LAKE ST 2118 N LABANY AVE 2939 W FIFTH AVE 2534 W WASHINGTON BLVD 2943 W ADAMS ST 2536 W MAYPOLE AVE 2934 W MADISON ST 2932 W MADISON ST 2932 W MADISON ST 2932 W JAKE ST 2741 W JACKSON BLVD 3128 W WALNUT ST 639 N TRUMBULL AVE 3154 W WALNUT ST 3156 W LAKE ST | Owned by City | C1-2 C1-2 C2-2 M1-1 RT-4 M1-2 M1-2 M1-2 M1-2 RT-4 RT-4 C1-2 M1-1 RT-4 PMD 4 C1-2 PMD 4 RT-4 RT-4 RT-4 RT-4 RT-4 RT-4 RT-4 RT- | 27 EAST GARFIELD PARK 27 EAST GARRIELD PARK 27 NEAR WEST SIDE 27 EAST GARFIELD PARK 27 EAST GARRIELD PARK 27 EAST GARRIELD PARK 28 EAST GARRIELD PARK 29 EAST GARRIELD PARK 27 EAST GARRIELD PARK 27 EAST GARRIELD PARK 28 NEAR WEST SIDE 29 EAST GARRIELD PARK 27 NEAR WEST SIDE 27 EAST GARRIELD PARK 28 EAST GARRIELD PARK 29 NEAR WEST SIDE 21 EAST GARRIELD PARK 27 EAST GARRIELD PARK 27 EAST GARRIELD PARK 28 EAST GARRIELD PARK 29 EAST GARRIELD PARK 21 EAST GARRIELD PARK 21 EAST GARRIELD PARK 22 EAST GARRIELD PARK 23 EAST GARRIELD PARK 24 EAST GARRIELD PARK 26 EAST GARRIELD PARK 27 EAST GARRIELD PARK 28 HUMBOLDT PARK 27 EAST GARRIELD PARK 28 EAST GARRIELD PARK 27 EAST GARRIELD PARK 28 EAST GARRIELD PARK 29 EAST GARRIELD PARK 21 EAST GARRIELD PARK 21 EAST GARRIELD PARK 21 EAST GARRIELD PARK 21 EAST GARRIELD PARK 22 EAST GARRIELD PARK 23 HUMBOLDT PARK 24 HUMBOLDT PARK 26 HUMBOLDT PARK 27 HUMBOLDT PARK | Unverified Partially Verified Partially Verified Verified Unverified | 2/18/1986 - 12/2/1974 - 2/27/2019 - - 5/29/1969 - |
| 12-07-319-017-0000 16-12-427-028-0000 16-12-427-054-0000 16-12-427-062-0000 16-13-205-027-0000 16-13-205-027-0000 16-13-33-001-0000 16-12-332-001-0000 16-12-312-019-0000 16-12-312-019-0000 16-12-312-019-0000 16-13-116-008-0000 16-13-116-008-0000 16-12-310-009-0000 16-12-310-009-0000 16-12-310-009-0000 16-12-310-009-0000 16-12-310-009-0000 16-11-211-008-0000 16-11-211-008-0000 16-11-211-008-0000 16-11-211-008-0000 16-11-211-008-0000 16-11-211-008-0000 16-11-211-008-0000 16-11-211-008-0000 16-11-211-008-0000 16-11-211-008-0000 16-11-211-008-0000 16-11-211-008-0000 16-11-211-008-0000 16-11-211-008-0000 | 2847 W MADISON ST 2001 W LAKE ST 2018 W MADISON ST 22 N CAMPBELL AVE 2547 W WARREN BLVD 2634 W WILCON ST 2654 W ADAMS ST 139 N MOZART ST 131 N MOZART ST 131 N MOZART ST 3124 W LAKE ST 218 N ALBANY AVE 2939 W FIFTH AVE 2534 W WASHINGTON BLVD 2943 W ADAMS ST 2536 W MAYPOLE AVE 2934 W MADISON ST 2536 W MAYPOLE AVE 2934 W MADISON ST 2549 W LAKE ST 2741 W JACKSON BLVD 2737 W JACKSON BLVD 2737 W JACKSON BLVD 2737 W JACKSON BLVD 3128 W WALNUT ST 639 N TRUMBULL AVE 3154 W WALNUT ST 3156 W LAKE ST 3314 W OHIO ST 550 N TRUMBULL AVE 550 N TRUMBULL AVE 551 W WALNUT ST 550 N TRUMBULL AVE | Owned by City | C1-2 C1-2 C2-2 M1-1 RT-4 M1-2 M1-2 M1-2 RT-4 RT-4 C1-2 M1-1 RT-4 PMD 4 C1-2 C1-2 PMD 4 RT-4 RT-4 RT-4 RT-4 RT-4 RT-4 RT-3 RT-4 RT-4 RT-4 RT-4 RT-4 RT-4 RT-4 RT-4 | 27 EAST GARFIELD PARK 27 EAST GARFIELD PARK 27 NEAR WEST SIDE 27 EAST GARFIELD PARK 27 EAST GARFIELD PARK 27 EAST GARFIELD PARK 28 EAST GARFIELD PARK 29 EAST GARFIELD PARK 20 EAST GARFIELD PARK 21 EAST GARFIELD PARK 22 EAST GARFIELD PARK 23 NEAR WEST SIDE 24 EAST GARFIELD PARK 25 NEAR WEST SIDE 26 EAST GARFIELD PARK 27 NEAR WEST SIDE 27 EAST GARFIELD PARK 28 EAST GARFIELD PARK 29 EAST GARFIELD PARK 21 EAST GARFIELD PARK 21 EAST GARFIELD PARK 22 EAST GARFIELD PARK 23 EAST GARFIELD PARK 24 EAST GARFIELD PARK 25 EAST GARFIELD PARK 26 EAST GARFIELD PARK 27 EAST GARFIELD PARK 28 EAST GARFIELD PARK 29 EAST GARFIELD PARK 21 HUMBOLDT PARK 27 HUMBOLDT PARK 28 HUMBOLDT PARK 27 HUMBOLDT PARK 28 HUMBOLDT PARK | Unverified | 2/18/1986 - 12/2/1974 - 2/27/2019 - |
| 12-07-319-017-0000 16-12-427-028-0000 16-12-427-054-0000 16-12-427-062-0000 16-13-205-027-0000 16-13-205-027-0000 16-13-338-001-0000 16-12-333-001-0000 16-12-312-019-0000 16-12-312-019-0000 16-13-116-008-0000 16-13-316-008-0000 16-12-310-0000 16-12-310-0000 16-12-310-0000 16-12-310-0000 16-12-310-0000 16-12-310-0000 16-12-310-0000 16-13-216-008-0000 16-13-216-008-0000 16-13-216-008-0000 16-13-216-008-0000 16-11-213-008-0000 16-11-213-008-0000 16-11-213-008-0000 16-11-213-008-0000 16-11-213-008-0000 16-11-213-008-0000 16-11-213-008-0000 16-11-213-008-0000 16-11-213-008-0000 16-11-213-008-0000 16-11-213-008-0000 16-11-218-013-00000 16-11-218-013-00000 16-11-218-013-00000 16-11-218-013-000000 16-11-218-013-000000 | 2847 W MADISON ST 2001 W LAKE ST 2018 W MADISON ST 22 N CAMPBELL AVE 2547 W WARREN BLVD 2634 W WILCON ST 2654 W ADAMS ST 139 N MOZART ST 131 N MOZART ST 131 N MOZART ST 3124 W LAKE ST 218 N ALBANY AVE 2939 W FIFTH AVE 2534 W WASHINGTON BLVD 2943 W ADAMS ST 2536 W MADISON ST 2932 W MADISON ST 2932 W MADISON ST 2932 W MADISON ST 2549 W LAKE ST 2741 W JACKSON BLVD 2737 W JACKSON BLVD 2737 W JACKSON BLVD 3128 W WALNUT ST 639 N TRUMBULL AVE 3154 W WALNUT ST 3156 W LAKE ST 3114 W OHIO ST 550 N TRUMBULL AVE 2112 W VAN BUREN ST 2563 W LAKE ST | Owned by City | C1-2 C1-2 C1-2 C2-2 M1-1 RT-4 M1-2 M1-2 M1-2 RT-4 RT-4 RT-4 PMD 4 C1-2 C1-2 PMD 4 RT-4 RT-4 RT-4 RT-4 RT-4 RT-4 RT-4 RT- | 27 EAST GARFIELD PARK 27 EAST GARRIELD PARK 27 NEAR WEST SIDE 27 EAST GARRIELD PARK 27 NEAR WEST SIDE 27 EAST GARRIELD PARK 27 NEAR WEST SIDE 27 EAST GARRIELD PARK 27 NEAR WEST SIDE 27 EAST GARRIELD PARK 28 EAST GARRIELD PARK 29 EAST GARRIELD PARK 21 EAST GARRIELD PARK 21 EAST GARRIELD PARK 22 EAST GARRIELD PARK 23 HUMBOLDT PARK 24 EAST GARRIELD PARK 25 HUMBOLDT PARK 26 HUMBOLDT PARK 27 HARR WEST SIDE | Unverified | 2/18/1986 - 12/2/1974 - 2/27/2019 - - 5/29/1969 - |
| 12-07-319-017-0000 16-12-427-028-0000 16-12-427-054-0000 16-12-327-054-0000 16-13-205-027-0000 16-13-205-027-0000 16-13-23-001-0000 16-12-323-001-0000 16-12-312-019-0000 16-12-312-019-0000 16-13-108-012-0000 16-13-116-008-0000 16-13-116-008-0000 16-12-310-305-0000 16-12-310-00000 16-12-310-00000 16-12-310-00000000000000000000000000000000 | 2847 W MADISON ST 2001 W LAKE ST 2618 W MADISON ST 22 N CAMPBELL AVE 2547 W WARREN BLVD 2634 W WILCOX ST 2654 W ADAMS ST 139 N MOZART ST 131 N MOZART ST 3124 W LAKE ST 218 N ALBANY AVE 2939 W FIFTH AVE 2534 W WASHINGTON BLVD 2943 W ADAMS ST 2536 W MAYPOLE AVE 2934 W MADISON ST 2932 W MADISON ST 2932 W MADISON ST 2932 W MADISON ST 2931 W ALAKE ST 2741 W JACKSON BLVD 3128 W WALNUT ST 639 N TRUMBULL AVE 3154 W WALNUT ST 3156 W LAKE ST 3314 W OHIO ST 550 N TRUMBULL AVE 2912 W VAN BUREN ST 2563 W LAKE ST | Owned by City | C1-2 C1-2 C2-2 M1-1 RT-4 M1-2 M1-2 M1-2 RT-4 RT-4 RT-4 PMD 4 C1-2 PMD 4 RT-4 RT-4 RT-4 RT-4 RT-4 RT-4 RT-4 RT- | 27 EAST GARFIELD PARK 27 EAST GARRIELD PARK 27 NEAR WEST SIDE 27 EAST GARFIELD PARK 27 EAST GARRIELD PARK 27 EAST GARRIELD PARK 27 EAST GARRIELD PARK 28 EAST GARRIELD PARK 29 EAST GARRIELD PARK 20 EAST GARRIELD PARK 21 EAST GARRIELD PARK 22 EAST GARRIELD PARK 23 NEAR WEST SIDE 24 EAST GARRIELD PARK 26 EAST GARRIELD PARK 27 EAST GARRIELD PARK 27 EAST GARRIELD PARK 28 EAST GARRIELD PARK 29 EAST GARRIELD PARK 21 EAST GARRIELD PARK 21 EAST GARRIELD PARK 22 EAST GARRIELD PARK 23 EAST GARRIELD PARK 24 EAST GARRIELD PARK 25 EAST GARRIELD PARK 26 EAST GARRIELD PARK 27 EAST GARRIELD PARK 28 EAST GARRIELD PARK 29 EAST GARRIELD PARK 21 EAST GARRIELD PARK 21 EAST GARRIELD PARK 22 EAST GARRIELD PARK 23 EAST GARRIELD PARK 24 EAST GARRIELD PARK 26 EAST GARRIELD PARK 27 EAST GARRIELD PARK 28 EAST GARRIELD PARK 29 EAST GARRIELD PARK 21 EAST GARRIELD PARK 21 EAST GARRIELD PARK 22 EAST GARRIELD PARK 23 EAST GARRIELD PARK 24 EAST GARRIELD PARK 25 EAST GARRIELD PARK 26 EAST GARRIELD PARK 27 EAST GARRIELD PARK 28 EAST GARRIELD PARK 29 EAST GARRIELD PARK 21 EAST GARRIELD PARK 21 EAST GARRIELD PARK 21 EAST GARRIELD PARK 22 EAST GARRIELD PARK 23 EAST GARRIELD PARK 24 EAST GARRIELD PARK 25 EAST GARRIELD PARK 26 EAST GARRIELD PARK 27 EAST GARRIELD PARK 27 EAST GARRIELD PARK 28 EAST GARRIELD PARK 29 EAST GARRIELD PARK 21 EAST GARRIELD PARK 21 EAST GARRIELD PARK 21 EAST GARRIELD PARK 21 EAST GARRIELD PARK 22 EAST GARRIELD PARK 23 EAST GARRIELD PARK 24 EAST GARRIELD PARK 25 EAST GARRIELD PARK 26 EAST GARRIELD PARK 27 EAST GARRIELD PARK 28 EAST GARRIELD PARK 29 EAST GARRIELD PARK 21 EAS | Unverified | 2/18/1986 - 12/2/1974 - 2/27/2019 - - 5/29/1969 - |
| 12-07-319-017-0000 16-12-427-028-0000 16-12-427-054-0000 16-12-427-062-0000 16-13-205-027-0000 16-13-205-027-0000 16-13-233-001-0000 16-12-312-019-0000 16-12-312-019-0000 16-12-312-019-0000 16-13-310-010-0000 16-13-310-0000 16-13-310-0000 16-13-310-000000 16-13-310-00000 16-13-310-00000 16-12-310-00000 16-12-310-000000 16-13-216-008-0000 16-13-216-008-0000 16-13-216-008-0000 16-13-216-008-0000 16-13-216-008-0000 16-13-216-008-0000 16-13-216-008-0000 16-13-216-008-0000 16-13-216-008-0000 16-13-216-008-0000 16-13-216-008-0000 16-13-218-008-0000 16-13-218-008-0000 16-13-218-008-0000 16-13-218-008-0000 16-13-218-008-0000 16-13-218-008-0000 16-13-218-008-0000 16-13-218-008-0000 16-13-218-008-0000 16-13-218-008-0000 16-13-218-008-0000 16-13-218-008-0000 16-13-218-008-0000 16-13-218-008-0000 16-13-218-008-0000 16-13-218-008-0000 | 2847 W MADISON ST 2001 W LAKE ST 2618 W MADISON ST 22 N CAMPBELL AVE 2547 W WARREN BLVD 2634 W WILCON ST 2654 W ADAMS ST 139 N MOZART ST 131 N MOZART ST 131 N MOZART ST 3124 W LAKE ST 218 N ALBANY AVE 2534 W WASHINGTON BLVD 2943 W ADAMS ST 2536 W MAYPOLE AVE 2934 W MADISON ST 2536 W MAYPOLE AVE 2934 W MADISON ST 2737 W JACKSON BLVD 2737 W JACKSON BLVD 2737 W JACKSON BLVD 3128 W WALNUT ST 3156 W LAKE ST 314 W OHIO ST 550 N TRUMBULL AVE 2912 W WAN BUREN ST 2563 W LAKE ST 2563 W LAKE ST 2563 W LAKE ST 2565 N TRUMBULL AVE | Owned by City | C1-2 C1-2 C2-2 M1-1 RT-4 M1-2 M1-2 M1-2 RT-4 RT-4 C1-2 M1-1 RT-4 PMD 4 C1-2 C1-2 PMD 4 RT-4 RT-4 RT-4 RT-4 RT-4 RT-4 RT-4 RT- | 27 EAST GARFIELD PARK 27 EAST GARFIELD PARK 27 EAST GARFIELD PARK 27 NEAR WEST SIDE 27 NEAR WEST SIDE 27 NEAR WEST SIDE 27 NEAR WEST SIDE 27 EAST GARFIELD PARK 27 EAST GARFIELD PARK 27 EAST GARFIELD PARK 28 EAST GARFIELD PARK 29 EAST GARFIELD PARK 20 EAST GARFIELD PARK 21 EAST GARFIELD PARK 22 EAST GARFIELD PARK 23 NEAR WEST SIDE 24 EAST GARFIELD PARK 27 NEAR WEST SIDE 27 EAST GARFIELD PARK 28 NEAR WEST SIDE 29 EAST GARFIELD PARK 29 EAST GARFIELD PARK 21 EAST GARFIELD PARK 21 EAST GARFIELD PARK 22 EAST GARFIELD PARK 23 EAST GARFIELD PARK 24 EAST GARFIELD PARK 25 EAST GARFIELD PARK 26 EAST GARFIELD PARK 27 EAST GARFIELD PARK 28 EAST GARFIELD PARK 29 EAST GARFIELD PARK 21 EAST GARFIELD PARK 27 EAST GARFIELD PARK 28 HUMBOLDT PARK 29 HUMBOLDT PARK 21 EAST GARFIELD PARK 27 HEAR WEST SIDE 28 NEAR WEST SIDE 29 NEAR WEST SIDE 21 HUMBOLDT PARK 27 NEAR WEST SIDE 21 HUMBOLDT PARK | Unverified | 2/18/1986 - 12/2/1974 - 2/27/2019 - - 5/29/1969 - |
| 12-07-319-017-0000 16-12-427-028-0000 16-12-427-054-0000 16-12-427-062-0000 16-13-205-027-0000 16-13-205-027-0000 16-13-330-021-0000 16-12-333-001-0000 16-12-312-019-0000 16-12-312-019-0000 16-13-116-008-0000 16-13-316-008-0000 16-12-310-0000 16-12-310-0000 16-12-310-0000 16-12-310-0000 16-12-310-0000 16-12-310-0000 16-12-310-0000 16-11-3116-008-0000 16-11-3116-008-0000 16-11-3116-008-0000 16-11-3116-008-0000 16-11-3116-008-0000 16-11-3118-008-0000 16-11-318-008-0000 16-11-318-008-0000 16-11-318-008-0000 16-11-318-008-0000 16-11-318-008-0000 16-11-318-008-0000 16-11-318-008-0000 16-11-318-008-0000 16-11-318-008-0000 16-11-318-008-0000 16-11-318-008-0000 16-11-318-008-0000 16-11-318-008-0000 16-11-318-008-0000 16-11-318-008-0000 16-11-318-008-0000 16-11-318-008-0000 16-11-318-008-0000 | 2847 W MADISON ST 2001 W LAKE ST 2018 W MADISON ST 22 N CAMPBELL AVE 2547 W WARREN BLVD 2634 W WILCON ST 2654 W ADAMS ST 139 N MOZART ST 131 N MOZART ST 131 N MOZART ST 3124 W LAKE ST 218 N ALBANY AVE 2939 W FIFTH AVE 2534 W WASHINGTON BLVD 2943 W ADAMS ST 2536 W MADISON ST 2932 W MADISON ST 2932 W MADISON ST 2549 W LAKE ST 2741 W JACKSON BLVD 2737 W JACKSON BLVD 2737 W JACKSON BLVD 3128 W WALNUT ST 3156 W LAKE ST 3156 W LAKE ST 3156 W LAKE ST 3156 W LAKE ST 2551 W MALWILL AVE 3154 W WALNUT ST 3156 W LAKE ST 3156 W LAKE ST 2551 W AND ST 2552 W MADISON ST 2563 W LAKE ST 2553 W LAKE ST 2554 W LAKE ST 2554 W LAKE ST 2554 W LAKE ST 2552 W MAPPOLE AVE | Owned by City | C1-2 C1-2 C2-2 M1-1 RT-4 M1-2 M1-2 M1-2 M1-2 RT-4 C1-2 M1-1 RT-4 PMD 4 C1-2 C1-2 PMD 4 RT-4 RT-4 RT-4 RT-4 RT-4 RT-4 RT-4 RT- | 27 EAST GARFIELD PARK 27 EAST GARFIELD PARK 27 NEAR WEST SIDE 27 EAST GARFIELD PARK 27 NEAR WEST SIDE 27 EAST GARFIELD PARK 27 NEAR WEST SIDE 27 EAST GARFIELD PARK 27 NEAR WEST SIDE 27 EAST GARFIELD PARK 28 EAST GARFIELD PARK 29 EAST GARFIELD PARK 21 EAST GARFIELD PARK 22 EAST GARFIELD PARK 23 HUMBOLDT PARK 24 HUMBOLDT PARK 25 HUMBOLDT PARK 26 HUMBOLDT PARK 27 NEAR WEST SIDE 27 HEAR WEST SIDE 27 HEAR WEST SIDE | Unverified | 2/18/1986 - 12/2/1974 - 2/27/2019 - - 5/29/1969 - |
| 12-07-319-017-0000 16-12-427-028-0000 16-12-427-054-0000 16-12-427-062-0000 16-13-205-027-0000 16-13-205-027-0000 16-13-205-027-0000 16-12-312-019-0000 16-12-312-019-0000 16-12-312-019-0000 16-13-116-008-0000 16-13-116-008-0000 16-12-3108-012-0000 16-12-3108-012-0000 16-12-3108-0000 16-12-3108-0000 16-12-3108-0000 16-12-3108-0000 16-12-3108-0000 16-12-3108-0000 16-12-3108-0000 16-13-216-009-0000 16-13-216-009-0000 16-13-216-009-0000 16-13-118-108-0000 16-13-118-108-0000 16-118-118-108-0000 16-118-118-108-0000 16-118-118-108-0000 16-118-118-108-0000 16-118-118-108-0000 16-118-118-108-0000 16-118-118-108-0000 16-118-118-108-0000 16-118-118-108-0000 16-118-118-108-0000 16-118-118-108-0000 16-118-118-018-0000 16-118-118-018-0000 16-118-118-018-0000 16-118-118-018-0000 16-118-118-018-0000 16-118-118-018-0000 16-118-118-018-0000 | 2847 W MADISON ST 2001 W LAKE ST 2618 W MADISON ST 22 N CAMPBELL AVE 2547 W WARREN BLVD 2634 W WILCOX ST 2654 W ADAMS ST 139 N MOZART ST 131 N MOZART ST 131 N MOZART ST 3124 W LAKE ST 218 N ALBANY AVE 2934 W FIFTH AVE 2534 W WASHINGTON BLVD 2943 W ADAMS ST 2536 W MAYPOLE AVE 2934 W MADISON ST 2932 W MADISON ST 2932 W MADISON ST 2932 W MADISON ST 2536 W LAKE ST 2741 W JACKSON BLVD 3128 W WALNUT ST 639 N TRUMBULL AVE 3154 W WALNUT ST 3156 W LAKE ST 3314 W OHIO ST 550 N TRUMBULL AVE 2912 W VAN BUREN ST 2563 W LAKE ST 3314 W OHIO ST 556 N TRUMBULL AVE 2912 W VAN BUREN ST 2563 W LAKE ST 551 N TRUMBULL AVE 2512 W MAYPOLE AVE 552 W MAYPOLE AVE 552 W MAYPOLE AVE 553 W LAKE ST 551 N TRUMBULL AVE 552 W MAYPOLE AVE | Owned by City | C1-2 C1-2 C2-2 M1-1 RT-4 M1-2 M1-2 M1-2 RT-4 RT-4 C1-2 M1-1 RT-4 PMD 4 C1-2 PMD 4 RT-4 RT-4 RT-4 RT-4 RT-4 RT-4 RT-4 RT- | 27 EAST GARFIELD PARK 27 EAST GARRIELD PARK 27 NEAR WEST SIDE 27 EAST GARFIELD PARK 27 EAST GARRIELD PARK 27 EAST GARRIELD PARK 28 EAST GARRIELD PARK 29 EAST GARRIELD PARK 20 EAST GARRIELD PARK 21 EAST GARRIELD PARK 22 EAST GARRIELD PARK 23 NEAR WEST SIDE 24 EAST GARRIELD PARK 25 NEAR WEST SIDE 26 EAST GARRIELD PARK 27 EAST GARRIELD PARK 28 EAST GARRIELD PARK 29 EAST GARRIELD PARK 21 EAST GARRIELD PARK 21 EAST GARRIELD PARK 22 EAST GARRIELD PARK 23 EAST GARRIELD PARK 24 EAST GARRIELD PARK 25 EAST GARRIELD PARK 26 EAST GARRIELD PARK 27 EAST GARRIELD PARK 28 EAST GARRIELD PARK 29 EAST GARRIELD PARK 21 EAST GARRIELD PARK 21 EAST GARRIELD PARK 22 EAST GARRIELD PARK 23 EAST GARRIELD PARK 24 EAST GARRIELD PARK 26 EAST GARRIELD PARK 27 EAST GARRIELD PARK 28 EAST GARRIELD PARK 29 EAST GARRIELD PARK 21 EAST GARRIELD PARK 21 EAST GARRIELD PARK 22 EAST GARRIELD PARK 23 EAST GARRIELD PARK 24 EAST GARRIELD PARK 25 EAST GARRIELD PARK 26 EAST GARRIELD PARK 27 EAST GARRIELD PARK 28 EAST GARRIELD PARK 29 EAST GARRIELD PARK 21 EAST GARRIELD PARK 21 EAST GARRIELD PARK 22 EAST GARRIELD PARK 23 EAST GARRIELD PARK 24 EAST GARRIELD PARK 25 EAST GARRIELD PARK 26 EAST GARRIELD PARK 27 EAST GARRIELD PARK 28 EAST GARRIELD PARK 29 EAST GARRIELD PARK 21 EAST GARRIELD PARK 21 EAST GARRIELD PARK 21 EAST GARRIELD PARK 22 EAST GARRIELD PARK 23 EAST GARRIELD PARK 24 EAST GARRIELD PARK 25 EAST GARRIELD PARK 26 EAST GARRIELD PARK 27 EAST GARRIELD PARK 27 EAST GARRIELD PARK 28 EAST GARRIELD PARK 29 EAST GARRIELD PARK 21 EAST GARRIELD PARK 21 EAST GARRIELD PARK 21 EAST GARRIELD PARK 21 EAST GARRIELD PARK 22 EAST GARRIELD PARK 24 EAST GARRIELD PARK 25 EAST GARRIELD PARK 26 EAST GARRIELD PARK 27 EAST GARRIELD PARK 27 EAST GARRIELD PARK 28 EAST GARRIELD PARK 29 EAST GARRIELD PARK 29 EAST GARRIELD PARK 21 EAST GARRIELD PARK 21 EAST GARRIELD PARK 21 EAST GARRIELD PARK 21 EAST GARRIELD PARK 22 EAST GARRIELD PARK 25 EAST GARRIELD PARK 26 EAST GARRIELD PARK 27 EAST GA | Unverified | 2/18/1986 - 12/2/1974 - 2/27/2019 - - 5/29/1969 - |
| 12-07-319-017-0000 16-12-427-028-0000 16-12-427-054-0000 16-12-427-054-0000 16-13-205-027-0000 16-13-205-027-0000 16-13-320-0010000 16-12-312-019-0000 16-12-312-019-0000 16-12-312-019-0000 16-12-312-019-0000 16-13-31-019-0000 16-13-31-019-0000 16-13-31-019-0000 16-13-31-019-0000 16-13-31-019-0000 16-13-31-019-0000 16-13-216-008-0000 16-13-216-008-0000 16-13-216-009-0000 16-13-216-009-0000 16-13-216-009-0000 16-13-216-009-0000 16-13-216-009-0000 16-13-218-018-0000 16-12-318-018-0000 16-12-318-018-0000 16-11-211-006-0000 16-11-211-006-0000 16-11-211-006-0000 16-11-211-00000 16-11-211-00000 16-11-211-00000 16-11-211-00000 16-11-211-00000 16-11-211-000000 16-11-211-000000 16-11-211-000000 16-11-211-000000000000000000000000000000 | 2847 W MADISON ST 2001 W LAKE ST 2018 W MADISON ST 22 N CAMPBELL AVE 2547 W WARREN BLVD 2634 W WILCON ST 2654 W ADAMS ST 139 N MOZART ST 131 N MOZART ST 131 N MOZART ST 3124 W LAKE ST 218 N ALBANY AVE 2939 W FIFTH AVE 2534 W WASHINGTON BLVD 2943 W ADAMS ST 2536 W MAYPOLE AVE 2934 W MADISON ST 2536 W MAYPOLE AVE 2934 W MADISON ST 2549 W LAKE ST 2741 W JACKSON BLVD 2737 W JACKSON BLVD 2737 W JACKSON BLVD 3128 W WALNUT ST 3156 W LAKE ST 314 W WALNUT ST 3156 W LAKE ST 350 N TRUMBULL AVE 2512 W WAN BUREN ST 2563 W LAKE ST 2563 W LAKE ST 2563 W LAKE ST 2565 W TRUMBULL AVE 2512 W WAN BUREN ST 2565 W LAKE ST 2565 W TRUMBULL AVE 2512 W WAN BUREN ST 2565 W LAKE ST 2565 W TRUMBULL AVE 2522 W MAYPOLE AVE 2522 W MAYPOLE AVE 1666 W MADISON ST 3146 W WARREN BLVD | Owned by City | C1-2 C1-2 C2-2 M1-1 RT-4 M1-2 M1-2 M1-2 RT-4 RT-4 C1-2 M1-1 RT-4 PMD 4 C1-2 C1-2 PMD 4 RT-4 RT-4 RT-4 RT-4 RT-4 RT-4 RT-4 RT- | 27 EAST GARFIELD PARK 27 EAST GARFIELD PARK 27 NEAR WEST SIDE 28 EAST GARFIELD PARK 27 EAST GARFIELD PARK 27 EAST GARFIELD PARK 28 EAST GARFIELD PARK 29 EAST GARFIELD PARK 20 EAST GARFIELD PARK 21 EAST GARFIELD PARK 27 EAST GARFIELD PARK 28 EAST GARFIELD PARK 29 EAST GARFIELD PARK 20 NEAR WEST SIDE 21 EAST GARFIELD PARK 21 NEAR WEST SIDE 22 EAST GARFIELD PARK 23 NEAR WEST SIDE 24 EAST GARFIELD PARK 26 EAST GARFIELD PARK 27 EAST GARFIELD PARK 27 EAST GARFIELD PARK 28 EAST GARFIELD PARK 29 EAST GARFIELD PARK 21 EAST GARFIELD PARK 21 EAST GARFIELD PARK 22 EAST GARFIELD PARK 23 EAST GARFIELD PARK 24 HUMBOLDT PARK 25 EAST GARFIELD PARK 26 HUMBOLDT PARK 27 HUMBOLDT PARK 27 HUMBOLDT PARK 28 HUMBOLDT PARK 29 HUMBOLDT PARK 21 HUMBOLDT PARK 21 HUMBOLDT PARK 22 EAST GARFIELD PARK 23 HUMBOLDT PARK 24 HUMBOLDT PARK 25 HUMBOLDT PARK 26 HUMBOLDT PARK 27 HEAR WEST SIDE 27 NEAR WEST SIDE 27 EAST GARFIELD PARK | Unverified | 2/18/1986 - 12/2/1974 - 2/27/2019 - - 5/29/1969 - |
| 12-07-319-017-0000 16-12-427-028-0000 16-12-427-054-0000 16-12-427-062-0000 16-13-205-027-0000 16-13-205-027-0000 16-13-330-021-0000 16-12-333-001-0000 16-12-312-019-0000 16-12-312-019-0000 16-13-3116-008-0000 16-13-3116-008-0000 16-12-310-038-0000 16-12-310-038-0000 16-12-310-038-0000 16-12-310-038-0000 16-12-3116-008-0000 16-13-3116-008-0000 16-13-3116-008-0000 16-13-3116-008-0000 16-13-3116-008-0000 16-13-3116-008-0000 16-13-3116-008-0000 16-13-3116-008-0000 16-13-3118-008-0000 16-13-3118-008-0000 16-13-318-008-0000 16-11-2118-008-0000 16-11-218-008-0000 16-11-218-008-0000 16-11-218-008-0000 16-11-218-008-0000 16-11-218-008-0000 16-11-218-008-0000 16-11-218-008-0000 16-11-218-008-0000 16-11-218-008-0000 16-11-218-008-0000 16-11-218-008-0000 16-11-218-008-0000 16-11-218-008-0000 16-11-218-008-0000 16-11-218-008-0000 16-11-218-008-0000 16-11-218-008-0000 16-11-218-008-0000 16-11-218-008-0000 16-11-218-008-0000 | 2847 W MADISON ST 2001 W LAKE ST 2618 W MADISON ST 22 N CAMPBELL AVE 2547 W WARREN BLVD 2654 W WILCOX ST 2654 W ADAMS ST 139 N MOZART ST 131 N MOZART ST 1311 N MOZART ST 13124 W LAKE ST 2118 A LLBANY AVE 2939 W FIFTH AVE 2534 W WASHINGTON BLVD 2943 W ADAMS ST 2536 W MAYPOLE AVE 2934 W MADISON ST 2536 W MAYPOLE AVE 2934 W MADISON ST 2549 W LAKE ST 2741 W JACKSON BLVD 3128 W WALNUT ST 3156 W LAKE ST 3156 W LAKE ST 3156 W LAKE ST 3156 W LAKE ST 3563 W LAKE ST 3563 W LAKE ST 3563 W LAKE ST 3564 W LAKE ST 3564 W LAKE ST 3565 W MAYPOLE AVE 1666 W MADISON ST 3146 W WARREN BLVD 3123 W LAKE ST | Owned by City | C1-2 C1-2 C2-2 M1-1 RT-4 M1-2 M1-2 M1-2 M1-2 RT-4 RT-4 C1-2 M1-1 RT-4 PMD 4 C1-2 C1-2 PMD 4 RT-4 RT-4 RT-4 RT-4 RT-4 RT-4 RT-4 RT- | 27 EAST GARFIELD PARK 27 EAST GARFIELD PARK 27 NEAR WEST SIDE 27 EAST GARFIELD PARK 27 NEAR WEST SIDE 27 EAST GARFIELD PARK 27 NEAR WEST SIDE 28 EAST GARFIELD PARK 27 EAST GARFIELD PARK 28 EAST GARFIELD PARK 29 EAST GARFIELD PARK 21 EAST GARFIELD PARK 21 EAST GARFIELD PARK 22 EAST GARFIELD PARK 23 EAST GARFIELD PARK 24 EAST GARFIELD PARK 25 EAST GARFIELD PARK 26 EAST GARFIELD PARK 27 EAST GARFIELD PARK 28 HUMBOLDT PARK 29 HUMBOLDT PARK 21 HUMBOLDT PARK 21 HUMBOLDT PARK 22 EAST GARFIELD PARK 23 NEAR WEST SIDE 24 NEAR WEST SIDE 25 NEAR WEST SIDE 27 NEAR WEST SIDE 28 NEAR WEST SIDE 27 NEAR WEST SIDE 28 NEAR WEST SIDE 27 NEAR STATERLD PARK 27 EAST GARFIELD PARK | Unverified | 2/18/1986 - 12/2/1974 - 2/27/2019 - - 5/29/1969 - |
| 12-07-319-017-0000 16-12-427-028-0000 16-12-427-054-0000 16-12-427-054-0000 16-13-205-027-0000 16-13-205-027-0000 16-13-33-005-0000 16-12-332-001-0000 16-12-312-019-0000 16-12-312-019-0000 16-12-312-019-0000 16-13-316-008-0000 16-13-316-008-0000 16-12-316-008-0000 16-12-316-008-0000 16-12-316-008-0000 16-12-310-008-0000 16-12-310-008-0000 16-12-310-008-0000 16-12-310-008-0000 16-13-216-009-0000 16-11-211-006-0000 16-11-211-006-0000 16-11-2130-20000 16-11-2130-0000 16-11-2130-0000 16-11-2130-0000 16-11-2130-0000 16-11-2130-0000 16-11-2130-0000 16-11-2130-0000 16-11-2130-0000 16-11-2130-0000 16-11-2130-0000 16-11-2130-0000 16-11-2130-0000 16-11-2130-0000 16-11-2130-0000 16-11-2130-0000 16-11-2130-0000 16-11-2130-0000 16-11-2130-0000 16-11-2130-0000 16-11-2130-0000 16-11-2130-0000 16-11-2130-0000 16-11-2130-0000 16-11-2130-0000 16-11-2130-0000 16-11-2130-0000 16-11-2130-0000 16-11-2130-0000 | 2847 W MADISON ST 2001 W LAKE ST 2618 W MADISON ST 22 N CAMPBELL AVE 2547 W WARREN BLVD 2634 W WILCOX ST 2654 W ADAMS ST 139 N MOZART ST 131 N MOZART ST 131 N MOZART ST 3124 W LAKE ST 218 N ALBANY AVE 2939 W FIFTH AVE 2534 W WASHINGTON BLVD 2943 W ADAMS ST 2536 W MAYPOLE AVE 2934 W MADISON ST 2932 W MADISON ST 2932 W MADISON ST 2932 W JAKE ST 2741 W JACKSON BLVD 2737 W JACKSON BLVD 3128 W WALNUT ST 639 N TRUMBULL AVE 3154 W WALNUT ST 3156 W LAKE ST 3314 W OHIO ST 550 N TRUMBULL AVE 2912 W VAN BUREN ST 2563 W LAKE ST 3514 W OHIO ST 556 N TRUMBULL AVE 2912 W VAN BUREN ST 2545 W LAKE ST 3514 W OHIO ST 556 N TRUMBULL AVE 2912 W VAN BUREN ST 2565 W LAKE ST 651 N TRUMBULL AVE 2912 W WAYPOLE AVE 1666 W MADISON ST 3146 W WARPER BLVD 3123 W LAKE ST 3146 W WARREN BLVD | Owned by City | C1-2 C1-2 C1-2 C2-2 M1-1 RT-4 M1-2 M1-2 M1-2 RT-4 RT-4 C1-2 M1-1 RT-4 PMD 4 C1-2 PMD 4 RT-4 RT-4 RT-4 RT-4 RT-4 RT-4 RT-4 RT- | 27 EAST GARFIELD PARK 27 EAST GARRIELD PARK 27 NEAR WEST SIDE 27 EAST GARFIELD PARK 27 EAST GARFIELD PARK 27 EAST GARFIELD PARK 28 EAST GARFIELD PARK 29 EAST GARFIELD PARK 20 EAST GARFIELD PARK 21 EAST GARFIELD PARK 22 EAST GARFIELD PARK 23 NEAR WEST SIDE 24 EAST GARFIELD PARK 25 NEAR WEST SIDE 26 EAST GARFIELD PARK 27 EAST GARFIELD PARK 28 EAST GARFIELD PARK 29 EAST GARFIELD PARK 21 EAST GARFIELD PARK 21 EAST GARFIELD PARK 22 EAST GARFIELD PARK 23 EAST GARFIELD PARK 24 EAST GARFIELD PARK 25 EAST GARFIELD PARK 26 EAST GARFIELD PARK 27 EAST GARFIELD PARK 28 EAST GARFIELD PARK 29 EAST GARFIELD PARK 21 EAST GARFIELD PARK 21 EAST GARFIELD PARK 22 EAST GARFIELD PARK 23 EAST GARFIELD PARK 24 EAST GARFIELD PARK 26 EAST GARFIELD PARK 27 EAST GARFIELD PARK 28 EAST GARFIELD PARK 29 EAST GARFIELD PARK 21 EAST GARFIELD PARK 21 EAST GARFIELD PARK 22 EAST GARFIELD PARK 23 EAST GARFIELD PARK 24 EAST GARFIELD PARK 25 EAST GARFIELD PARK 26 EAST GARFIELD PARK 27 EAST GARFIELD PARK 28 EAST GARFIELD PARK 29 EAST GARFIELD PARK 21 EAST GARFIELD PARK 21 EAST GARFIELD PARK 21 EAST GARFIELD PARK 21 EAST GARFIELD PARK 22 EAST GARFIELD PARK 23 EAST GARFIELD PARK 24 EAST GARFIELD PARK 25 EAST GARFIELD PARK 26 EAST GARFIELD PARK 27 EAST GARFIELD PARK 28 EAST GARFIELD PARK 29 EAST GARFIELD PARK 21 EAST GARFIELD PARK 22 EAST GARFIELD PARK 21 EAST GARFIELD PARK 21 EAST GARFIELD PARK 22 EAST GARFIELD PARK 21 EAST GARFIELD PARK 22 EAST GARFIELD PARK 23 EAST GARFIELD PARK 24 EAST GARFIELD PARK 25 EAST GARFIELD PARK 26 EAST GARFIELD PARK 27 EAST GARFIELD PARK | Unverified | 2/18/1986 - 12/2/1974 - 2/27/2019 - - 5/29/1969 - |
| 12-07-319-017-0000 16-12-427-028-0000 16-12-427-054-0000 16-12-427-062-0000 16-13-205-027-0000 16-13-205-027-0000 16-13-330-021-0000 16-12-333-001-0000 16-12-312-019-0000 16-12-312-019-0000 16-13-3116-008-0000 16-13-3116-008-0000 16-12-310-038-0000 16-12-310-038-0000 16-12-310-038-0000 16-12-310-038-0000 16-12-3116-008-0000 16-13-3116-008-0000 16-13-3116-008-0000 16-13-3116-008-0000 16-13-3116-008-0000 16-13-3116-008-0000 16-13-3116-008-0000 16-13-3116-008-0000 16-13-3118-008-0000 16-13-3118-008-0000 16-13-318-008-0000 16-11-2118-008-0000 16-11-218-008-0000 16-11-218-008-0000 16-11-218-008-0000 16-11-218-008-0000 16-11-218-008-0000 16-11-218-008-0000 16-11-218-008-0000 16-11-218-008-0000 16-11-218-008-0000 16-11-218-008-0000 16-11-218-008-0000 16-11-218-008-0000 16-11-218-008-0000 16-11-218-008-0000 16-11-218-008-0000 16-11-218-008-0000 16-11-218-008-0000 16-11-218-008-0000 16-11-218-008-0000 16-11-218-008-0000 | 2847 W MADISON ST 2001 W LAKE ST 2618 W MADISON ST 22 N CAMPBELL AVE 2547 W WARREN BLVD 2654 W WILCOX ST 2654 W ADAMS ST 139 N MOZART ST 131 N MOZART ST 1311 N MOZART ST 13124 W LAKE ST 2118 N LLBANY AVE 2939 W FIFTH AVE 2534 W WASHINGTON BLVD 2943 W ADAMS ST 2536 W MAYPOLE AVE 2934 W MADISON ST 2536 W MAYPOLE AVE 2934 W MADISON ST 2549 W LAKE ST 2741 W JACKSON BLVD 3128 W WALNUT ST 3156 W LAKE ST 3156 W LAKE ST 3156 W LAKE ST 3156 W LAKE ST 3563 W LAKE ST 3563 W LAKE ST 3563 W LAKE ST 3564 W LAKE ST 3564 W LAKE ST 3565 W MAYPOLE AVE 1666 W MADISON ST 3146 W WARREN BLVD 3123 W LAKE ST | Owned by City | C1-2 C1-2 C2-2 M1-1 RT-4 M1-2 M1-2 M1-2 M1-2 RT-4 RT-4 C1-2 M1-1 RT-4 PMD 4 C1-2 C1-2 PMD 4 RT-4 RT-4 RT-4 RT-4 RT-4 RT-4 RT-4 RT- | 27 EAST GARFIELD PARK 27 EAST GARFIELD PARK 27 NEAR WEST SIDE 27 EAST GARFIELD PARK 27 NEAR WEST SIDE 27 EAST GARFIELD PARK 27 NEAR WEST SIDE 28 EAST GARFIELD PARK 27 EAST GARFIELD PARK 28 EAST GARFIELD PARK 29 EAST GARFIELD PARK 21 EAST GARFIELD PARK 21 EAST GARFIELD PARK 22 EAST GARFIELD PARK 23 EAST GARFIELD PARK 24 EAST GARFIELD PARK 25 EAST GARFIELD PARK 26 EAST GARFIELD PARK 27 EAST GARFIELD PARK 28 HUMBOLDT PARK 29 HUMBOLDT PARK 21 HUMBOLDT PARK 21 HUMBOLDT PARK 22 EAST GARFIELD PARK 23 NEAR WEST SIDE 24 NEAR WEST SIDE 25 NEAR WEST SIDE 27 NEAR WEST SIDE 28 NEAR WEST SIDE 27 NEAR WEST SIDE 28 NEAR WEST SIDE 27 NEAR STATERLD PARK 27 EAST GARFIELD PARK | Unverified | 2/18/1986 - 12/2/1974 - 2/27/2019 - - 5/29/1969 - |

| 16-11-209-028-0000 16-11-131-024-0000 | 628 N ST LOUIS AVE 407 N RIDGEWAY AVE | Owned by City - Owned by City - | RS-3 RT-4 | 27 HUMBOLDT PARK 27 HUMBOLDT PARK | Unverified Unverified | |
|------------------------------------------------------------------------------------------------------------------------------------------------------------------------------------------------------------------------------------------------------------------------------------------------------------------------------------------------------------------------------------------------------------------------------------------------------------------------------------------------------------------------------------------------------------------------------------------------------------------------------------------------------------------------------------------------------------------------------------------------------------------------------------------------------------------------------------------------------------------------------------------------------------------------------------------------------------------------------------------------------------------------------------------------------------------------------------------------------------------------------------------------------------------------------------------------------------------------------------------------------------------------------------------------------------------------------------------------------------------------------------------------------------------------------------------------------------------------------|--------------------------------------------------------------------------------------------------------------------------------------------------------------------------------------------------------------------------------------------------------------------------------------------------------------------------------------------------------------------------------------------------------------------------------------------------------------------------------------------------------------------------------------------------------------------------------------------------------------------------------------------------------------------------------------------------------------------------------------------------------------------------------------------------------------------------------------------------------------------------------------------------------------------------------------------------------------------------------------------------------------------------------------------------------------------------------------------------------------------------------------------------------------------------------------------------------------------------------------------------------------------------------------------------------------------------------------------------------------------------------------------------------------------------------------------------------------------------------------------------------------------------------------------------------------------------------------------------------------------------------------------------------------------------------------------------------------------------------------------------------------------------------------------------------------------------------------------------------------------------------------------------------------------------------------------------------------------------------------------------------------------------------------------------------------------------------------------------------------------------------|---------------------------------------------------------------------------------------------------------------------------------------------------------------------------------------------------------------------------------------------------------------------------------------------------------------------------------------------------------------------------------------------------------------------------------------------------------------------------------------------------------------------------------------------------------------------------------------------------------------------------------------------------------------------------------------------------------------------------------------------------------------------------------------------------------------------------------------------------------------------------------------------------------------------------------------------------------------------------------------------------------------------------------------------------------------------------------------------------------------------------------------------------------------------------------------------------------------------------------------------------------------------------------------------------------------------------------------------------------------------------------------------------------------------------------|-----------------------------------------------------------------------------------------------------------------------------------------------------------------------------------------------------------------------------------------------------------------------------------------|--------------------------------------------------------------------------------------------------------------------------------------------------------------------------------------------------------------------------------------------------------------------------------------------------------------------------------------------------------------------------------------------------------------------------------------------------------------------------------------------------------------------------------------------------------------------------------------------------------------------------------------------------------------------------------------------------------------------------------------------------------------------------------------------------------------------------------------------------------------------------------------------------------------------------------------------------------------------------------------------------------------------------------------------------------------------------------------------------------------------------------------------------------------------------------------------------------------------------------------------------------------------------------------------------------------------------------------------------------------------------------------------------------------------------------------------------------------------------------------------------------------------------------------------------------------------------------------------------------------------------------------------------------------------------------------------------------------------------------------------------------------------------------------------------------------------------------------------------------------------------------------------------------------------------------------------------------------------------------------------------------------------------------------------------------------------------------------------------------------------------------|---------------------------------------------------------------------------------------------------------------------------------------------------------------------------------------------------------------------------------------------------------------------------------------------------------------------------------------------------------------------------------------------------------------------------------------------------------------------------------------------------------------------------------------------------------------------------------------------------------------------------------------------------------------------------------------------------------------------------------------------------------------------------------------------------------------------------------------------------------------------------------------------------------------------------------------------------------------------------------------------------------------------------------------------------------------------------------------------------------------------------------------------------------------------------------------------------------------------------------------------------------------------------------------------------------------------------------------------------------------------------------------------------------------------------------------------------------------------------------------------------------------------------------------------------------------------------------------------------------------------------------------------------------------------------------------------------------------------------------------------------------------------------------------------------------------------------------------------------------------------------------------------------------------------------------------------------------------------------|--------------|
| 16-11-132-005-0000 | 3651 W FERDINAND ST | Owned by City - Owned by City - | RT-4 | 27 HUMBOLDT PARK | Partially Verified | 3/30/1972 - |
| 16-11-124-026-0000 | 501 N LAWNDALE AVE | Owned by City - | RT-4 | 27 HUMBOLDT PARK | Unverified | |
| 16-11-121-038-0000 | 500 N HAMLIN AVE | Owned by City - | RT-4 | 27 HUMBOLDT PARK | Unverified | |
| 16-11-121-036-0000 | 506 N HAMLIN AVE | Owned by City - | RT-4 | 27 HUMBOLDT PARK | Unverified | |
| 16-12-107-023-0000 | 524 N ALBANY AVE | Owned by City - | RS-3 | 27 HUMBOLDT PARK | Unverified | |
| 16-11-104-028-0000 | 3740 W HURON ST | Owned by City - | RT-4 | 27 HUMBOLDT PARK | Unverified | |
| 16-11-204-017-0000 | 713 N HOMAN AVE | Owned by City - | RS-3 | 27 HUMBOLDT PARK | Unverified | |
| 16-11-223-003-0000 | 545 N SAWYER AVE | Owned by City - | RT-4 | 27 HUMBOLDT PARK | Partially Verified | 11/23/1981 - |
| 16-11-116-015-0000 | 615 N LAWNDALE AVE | Owned by City - | RT-4 | 27 HUMBOLDT PARK | Unverified | |
| 16-11-113-022-0000 | 621 N AVERS AVE | Owned by City - | RS-3 | 27 HUMBOLDT PARK | Unverified | - |
| 16-13-223-005-0000 | 2743 W GLADYS AVE | Owned by City - | RT-4 | 27 EAST GARFIELD PARK | Verified | 11/19/1998 - |
| 16-02-330-027-0000 | 836 N LAWNDALE AVE | Owned by City - | RS-3 | 27 HUMBOLDT PARK 27 HUMBOLDT PARK | Unverified | - |
| 16-02-415-008-0000 16-02-421-016-0000 | 937 N CENTRAL PARK AVE 821 N ST LOUIS AVE | Owned by City - | RS-3 RS-3 | 27 HUMBOLDT PARK | Unverified Unverified | |
| 16-02-421-016-0000 | 3131 W WASHINGTON BLVD | Owned by City - Owned by City - | RM-5 | 27 EAST GARFIELD PARK | Verified | 7/29/1998 - |
| 16-12-311-055-0000 | 2854 W WALNUT ST | Owned by City - | RT-4 | 27 EAST GARFIELD PARK | Partially Verified | 9/30/1971 - |
| 16-12-416-032-0000 | 2554 W MAYPOLE AVE | Owned by City - | PMD 4 | 27 NEAR WEST SIDE | Partially Verified | 4/24/1968 - |
| 16-12-416-028-0000 | 2564 W MAYPOLE AVE | Owned by City - | PMD 4 | 27 NEAR WEST SIDE | Partially Verified | 5/30/2006 - |
| 16-02-304-015-0000 | 1131 N HAMLIN AVE | Owned by City - | RS-3 | 27 HUMBOLDT PARK | Unverified | |
| 17-18-113-013-0000 | 2341 W ADAMS ST | Owned by City - | RM-5 | 27 NEAR WEST SIDE | Verified | 7/18/2014 - |
| 17-18-113-027-0000 | 2303 W ADAMS ST | Owned by City - | RM-5 | 27 NEAR WEST SIDE | Verified | 7/15/1981 - |
| 16-12-306-028-0000 | 2946 W FULTON ST | Owned by City - | RT-4 | 27 EAST GARFIELD PARK | Verified | 6/7/1999 - |
| 16-13-108-017-0000 | 2919 W MONROE ST | Owned by City - | C1-2 | 27 EAST GARFIELD PARK | Unverified | - |
| 16-12-316-004-0000 | 2819 W WALNUT ST | Owned by City - | RT-4 | 27 EAST GARFIELD PARK | Unverified | - |
| 16-13-103-039-0000 | 2914 W FIFTH AVE | Owned by City - | C1-2 | 27 EAST GARFIELD PARK | Unverified | - |
| 16-13-216-002-0000 | 2755 W JACKSON BLVD | Owned by City - | RT-4 | 27 EAST GARFIELD PARK | Unverified | - |
| 16-13-202-003-0000 | 2557 W MADISON ST | Owned by City - | C1-2 | 27 NEAR WEST SIDE | Unverified | |
| 17-18-219-002-0000 | 1823 W ADAMS ST | Owned by City - | B3-1 | 27 NEAR WEST SIDE | Unverified | - |
| 16-12-320-009-0000 | 3011 W LAKE ST | Owned by City - | M1-2 | 27 EAST GARFIELD PARK | Verified | 2/13/2001 - |
| 16-12-322-007-0000 | 2841 W LAKE ST | Owned by City - | M1-2 | 27 EAST GARFIELD PARK | Unverified | - |
| 16-12-419-006-0000 | 2567 W MAYPOLE AVE | Owned by City - | M1-1 | 27 NEAR WEST SIDE 27 EAST GARFIELD PARK | Unverified | - |
| 16-13-209-012-0000 | 2631 W WILCOX ST | Owned by City - Owned by City - | M1-2 | | Unverified Unverified | |
| 16-13-209-018-0000 16-12-312-014-0000 | 2609 W WILCOX ST 3132 W LAKE ST | Owned by City - Owned by City - | PD 843 M1-3 | 27 EAST GARFIELD PARK 27 EAST GARFIELD PARK | Unverified | - |
| 16-12-416-019-0000 | 2517 W LAKE ST | Owned by City - | PMD 4 | 27 NEAR WEST SIDE | Unverified | |
| 16-12-427-071-0000 | 2551 W WARREN BLVD | Owned by City - | C2-2 | 27 NEAR WEST SIDE | Partially Verified | 6/7/1979 - |
| 16-12-416-037-0000 | 2538 W MAYPOLE AVE | Owned by City - | PMD 4 | 27 NEAR WEST SIDE | Partially Verified | 7/15/2004 - |
| 17-18-113-024-0000 | 2309 W ADAMS ST | Owned by City - | RM-5 | 27 NEAR WEST SIDE | Verified | 10/29/1970 - |
| 17-18-113-028-0000 | 2301 W ADAMS ST | Owned by City - | RM-5 | 27 NEAR WEST SIDE | Verified | 11/17/1978 - |
| 16-12-326-004-0000 | 2955 W WASHINGTON BLVD | Owned by City - | RT-4 | 27 EAST GARFIELD PARK | Verified | 8/27/1998 - |
| 16-12-416-006-0000 | 2559 W LAKE ST | Owned by City - | PMD 4 | 27 NEAR WEST SIDE | Unverified | - |
| 16-13-108-015-0000 | 2931 W FIFTH AVE | Owned by City - | C1-2 | 27 EAST GARFIELD PARK | Unverified | - |
| 16-11-223-004-0000 | 543 N SAWYER AVE | Owned by City - | RT-4 | 27 HUMBOLDT PARK | Unverified | |
| 16-12-416-035-0000 | 2544 W MAYPOLE AVE | Owned by City - | PMD 4 | 27 NEAR WEST SIDE | Unverified | - |
| 16-12-416-023-0000 | 2507 W LAKE ST | Owned by City - | PMD 4 | 27 NEAR WEST SIDE | Unverified | - |
| 16-11-219-019-0000 | 528 N HOMAN AVE | Owned by City - | RT-4 | 27 HUMBOLDT PARK | Verified | 5/9/2016 - |
| 16-12-317-002-0000 | 135 N KEDZIE AVE | Owned by City - | C3-1 | 27 EAST GARFIELD PARK | Unverified | |
| 16-12-317-006-0000 | 3141 W LAKE ST | Owned by City - | C3-1 | 27 EAST GARFIELD PARK | Unverified | - |
| 17-07-429-005-0000 | | | | | | |
| | 1707 W WASHINGTON BLVD | Owned by City - | C1-2 | 27 NEAR WEST SIDE | Unverified | - |
| 17-07-327-014-0000 | 2011 W WASHINGTON BLVD | Owned by City - | RT-4 | 27 NEAR WEST SIDE | Partially Verified | |
| 17-07-327-014-0000 16-11-124-043-0000 | 2011 W WASHINGTON BLVD 506 N MONTICELLO AVE | Owned by City - Owned by City Y | RT-4 RT-4 | 27 NEAR WEST SIDE 27 HUMBOLDT PARK | Partially Verified Verified | 12/20/2018 - |
| 17-07-327-014-0000 16-11-124-043-0000 16-11-211-007-0000 | 2011 W WASHINGTON BLVD 506 N MONTICELLO AVE 637 N TRUMBULL AVE | Owned by City - Owned by City Y Owned by City - | RT-4 RT-4 RS-3 | 27 NEAR WEST SIDE 27 HUMBOLDT PARK 27 HUMBOLDT PARK | Partially Verified Verified Unverified | 12/20/2018 - |
| 17-07-327-014-0000 16-11-124-043-0000 16-11-211-007-0000 16-11-131-022-0000 | 2011 W WASHINGTON BLVD 506 N MONTICELLO AVE 637 N TRUMBULL AVE 411 N RIDGEWAY AVE | Owned by City - Owned by City Y Owned by City - Owned by City - | RT-4 RT-4 RS-3 RT-4 | 27 NEAR WEST SIDE 27 HUMBOLDT PARK 27 HUMBOLDT PARK 27 HUMBOLDT PARK | Partially Verified Verified Unverified Unverified | 12/20/2018 - |
| 17-07-327-014-0000 16-11-124-043-0000 16-11-211-007-0000 16-11-131-022-0000 16-11-131-043-0000 | 2011 W WASHINGTON BLVD 506 N MONTICELLO AVE 637 N TRUMBULL AVE 411 N RIDGEWAY AVE 416 N LAWNDALE AVE | Owned by City - Owned by City Y Owned by City - Owned by City - Owned by City - | RT-4 RT-4 RS-3 RT-4 RT-4 | 27 NEAR WEST SIDE 27 HUMBOLDT PARK 27 HUMBOLDT PARK 27 HUMBOLDT PARK 27 HUMBOLDT PARK | Partially Verified Verified Unverified Unverified Unverified | 12/20/2018 - |
| 17-07-327-014-0000 16-11-124-043-0000 16-11-211-007-0000 16-11-131-022-0000 16-11-131-043-0000 16-12-109-018-0000 | 2011 W WASHINGTON BLVD 506 N MONTICELLO AVE 637 N TRUMBULL AVE 411 N RIDGEWAY AVE 416 N LAWNDALE AVE 428 N TROY ST | Owned by City - Owned by City Y Owned by City - Owned by City - Owned by City - Owned by City - | RT-4 RT-4 RS-3 RT-4 RT-4 RS-3 | 27 NEAR WEST SIDE 27 HUMBOLDT PARK | Partially Verified Verified Unverified Unverified Unverified Unverified | |
| 17-07-327-014-0000 16-11-124-043-0000 16-11-211-007-0000 16-11-131-022-0000 16-11-131-043-0000 | 2011 W WASHINGTON BLVD 506 N MONTICELLO AVE 637 N TRUMBULL AVE 411 N RIDGEWAY AVE 416 N LAWNDALE AVE | Owned by City - Owned by City Y Owned by City - | RT-4 RT-4 RS-3 RT-4 RT-4 | 27 NEAR WEST SIDE 27 HUMBOLDT PARK 27 HUMBOLDT PARK 27 HUMBOLDT PARK 27 HUMBOLDT PARK | Partially Verified Verified Unverified Unverified Unverified | 12/20/2018 |
| 17-07-327-014-0000 16-11-124-043-0000 16-11-211-007-0000 16-11-131-022-0000 16-11-131-043-0000 16-12-109-018-0000 16-11-124-007-0000 | 2011 W WASHINGTON BLVD 506 N MONTICELLO AVE 637 N TRUMBULL AVE 411 N RIDGEWAY AVE 416 N LAWNDALE AVE 428 N TROY 5T 549 N LAWNDALE AVE | Owned by City - Owned by City Y Owned by City - | RT-4 RS-3 RT-4 RT-4 RS-3 RT-4 | 27 NEAR WEST SIDE 27 HUMBOLDT PARK | Partially Verified Verified Unverified Unverified Unverified Unverified Verified | |
| 17-07-327-014-0000 16-11-124-043-0000 16-11-211-007-0000 16-11-131-022-0000 16-11-131-043-0000 16-12-109-018-0000 16-11-124-007-0000 16-11-104-029-0000 | 2011 W WASHINGTON BLVD 506 N MONTICELLO AVE 637 N TRUMBULL AVE 411 N RIDGEWAY AVE 416 N LAWNDALE AVE 428 N TROY ST 499 N LAWNDALE AVE 3738 W HURON ST | Owned by City - Owned by City Y Owned by City - | RT-4 RT-4 RS-3 RT-4 RT-4 RS-3 RT-4 RT-4 | 27 NEAR WEST SIDE 27 HUMBOLDT PARK | Partially Verified Verified Unverified Unverified Unverified Unverified Verified Unverified | |
| 17-07-327-014-0000 16-11-124-043-0000 16-11-211-007-0000 16-11-131-022-0000 16-11-131-043-0000 16-12-109-018-0000 16-11-104-029-0000 16-11-103-028-0000 | 2011 W WASHINGTON BLVD 506 N MONTICELLO AVE 637 N TRUMBULL AVE 411 N RIDGEWAY AVE 416 N LAWNDALE AVE 428 N TROY ST 549 N LAWNDALE AVE 3738 W HURON ST 726 N HAMLIN AVE | Owned by City - Owned by City Y Owned by City - | RT-4 RT-4 RS-3 RT-4 RT-4 RS-3 RT-4 RT-4 | 27 NEAR WEST SIDE 27 HUMBOLDT PARK | Partially Verified Verified Unverified Unverified Unverified Unverified Verified Unverified Unverified | |
| 17-07-327-014-0000 16-11-124-043-0000 16-11-211-007-0000 16-11-131-022-0000 16-11-131-043-0000 16-11-131-043-0000 16-11-124-007-0000 16-11-104-029-0000 16-11-103-028-0000 16-11-201-024-0000 | 2011 W WASHINGTON BLVD 506 N MONTICELLO AVE 637 N TRUMBULL AVE 411 N RIDGEWAY AVE 416 N LAWNDALE AVE 428 N TROY ST 549 N LAWNDALE AVE 3738 W HURON ST 726 N HAMLIN AVE 738 N ST LOUIS AVE | Owned by City - | RT-4 RT-4 RS-3 RT-4 RT-4 RS-3 RT-4 RT-4 RT-4 RS-3 B3-1 RT-4 | 27 NEAR WEST SIDE 27 HUMBOLDT PARK | Partially Verified Verified Unverified Unverified Unverified Unverified Verified Verified Unverified Unverified Unverified Unverified Unverified Unverified Unverified Unverified | |
| 17-07-327-014-0000 16-11-124-043-0000 16-11-121-007-0000 16-11-131-022-0000 16-11-131-043-0000 16-11-131-043-0000 16-11-124-007-0000 16-11-104-029-0000 16-11-104-029-0000 16-11-201-024-0000 16-11-201-024-0000 16-11-104-104-0000 16-11-104-104-10000 16-11-107-01-10000000 16-11-107-01-000000000000000000000000000 | 2011 W WASHINGTON BLVD 506 N MONTICELLO AVE 637 N TRUMBULL AVE 411 N RIDGEWAY AVE 416 N LAWNDALE AVE 428 N TROY ST 549 N LAWNDALE AVE 3738 W HURON ST 726 N HAMLIN AVE 738 N ST LOUIS AVE 3501 W CHICAGO AVE 600 N CENTRAL PARK AVE 615 N KEDZIE AVE | Owned by City - | RT-4 RT-4 RS-3 RT-4 RT-4 RS-3 RT-4 RT-4 RS-3 B3-1 RT-4 C1-1 | 27 NEAR WEST SIDE 27 HUMBOLDT PARK | Partially Verified Verified Unverified Unverified Unverified Unverified Verified Verified Unverified Unverified Unverified Unverified Unverified Unverified Unverified Unverified | |
| 17-07-327-014-0000 16-11-124-043-0000 16-11-131-007-0000 16-11-131-043-0000 16-11-131-043-0000 16-11-131-043-0000 16-11-104-0000 16-11-104-029-0000 16-11-104-029-0000 16-11-101-009-0000 16-11-101-009-0000 16-11-101-009-0000 16-11-101-009-0000 16-11-101-001-00000 16-11-101-001-00000 16-11-101-001-00000 | 2011 W WASHINGTON BLVD 506 M MONTICELLO AVE 637 N TRUMBULL AVE 411 N RIDGEWAY AVE 416 N LAWNDALE AVE 428 N TROY ST 49 N LAWNDALE AVE 3738 W HURON ST 726 N HAMLIN AVE 3738 N ST LOUIS AVE 3501 W CHICAGO AVE 600 N CENTRAL PARK AVE 615 N KEDZIE AVE 619 N TROY ST | Owned by City - | RT-4 RT-4 RS-3 RT-4 RS-3 RT-4 RT-4 RT-4 RS-3 B3-1 RT-4 C1-1 RS-3 | 27 NEAR WEST SIDE 27 HUMBOLDT PARK | Partially Verified Verified Unverified | |
| 17-07-327-014-0000 16-11-124-043-0000 16-11-121-007-0000 16-11-131-022-0000 16-11-131-043-0000 16-11-134-007-0000 16-11-124-007-0000 16-11-103-028-0000 16-11-201-024-0000 16-11-201-009-0000 16-11-117-041-0000 16-12-102-012-0000 16-11-117-041-0000 16-11-117-041-0000 16-11-114-032-0000 | 2011 W WASHINGTON BLVD 506 N MONTICELLO AVE 637 N TRUMBULL AVE 411 N RIDGEWAY AVE 416 N LAWNDALE AVE 428 N TROY ST 549 N LAWNDALE AVE 3738 W HURON ST 726 N HAMLIN AVE 738 N ST LOUIS AVE 600 N CENTRAL PARK AVE 615 N KEDZIE AVE 619 N TROY ST 628 N RIDGEWAY AVE | Owned by City - | RT-4 RT-4 RS-3 RT-4 RT-4 RS-3 RT-4 RT-4 RS-3 B3-1 RT-4 C1-1 RS-3 RT-4 | 27 NEAR WEST SIDE 27 HUMBOLDT PARK | Partially Verified Verified Unverified Unverified Unverified Unverified Verified Unverified | |
| 17-07-327-014-0000 16-11-124-043-0000 16-11-121-007-0000 16-11-131-043-0000 16-11-131-043-0000 16-11-131-043-0000 16-11-131-043-0000 16-11-104-029-0000 16-11-104-029-0000 16-11-201-024-0000 16-11-201-009-0000 16-11-201-009-0000 16-11-104-103-0000 16-11-103-019-0000 16-11-103-019-0000 16-11-103-019-0000 16-11-103-019-0000 16-11-108-012-0000 | 2011 W WASHINGTON BLVD 506 N MONTICELLO AVE 637 N TRUMBULL AVE 411 N RIDGEWAY AVE 416 N LAWNDALE AVE 428 N TROY ST 549 N LAWNDALE AVE 3738 W HURON ST 726 N HAMILIN AVE 738 N ST LOUIS AVE 3501 W CHICAGO AVE 600 N CENTRAL PARK AVE 615 N KEDZIE AVE 619 N TROY ST 628 N RIDGEWAY AVE 525 N ALBANY AVE | Owned by City Y Owned by City Y Owned by City - | RT-4 RT-4 RS-3 RT-4 RS-3 RT-4 RT-4 RT-4 RS-3 B3-1 RT-4 C1-1 RS-3 RT-4 | 27 NEAR WEST SIDE 27 HUMBOLDT PARK | Partially Verified Verified Unverified Unverified Unverified Unverified Verified Unverified | - 9/1/1977 |
| 17-07-327-014-0000 16-11-124-043-0000 16-11-124-043-0000 16-11-131-022-0000 16-11-131-043-0000 16-11-131-043-0000 16-11-104-019-0000 16-11-104-029-0000 16-11-104-029-0000 16-11-101-024-0000 16-11-201-024-0000 16-11-101-01 | 2011 W WASHINGTON BLVD 506 N MONTICELLO AVE 637 N TRUMBULL AVE 411 N RIDGEWAY AVE 416 N LAWNDALE AVE 428 N TROY ST 549 N LAWNDALE AVE 3738 W HURON ST 726 N HAMLIN AVE 738 N ST LOUIS AVE 5501 W CHICAGO AVE 600 N CENTRAL PARK AVE 615 N KEDZIE AVE 619 N TROY ST 628 N RIDGEWAY AVE 525 N ALBANY AVE 2943 W FULTON ST | Owned by City - | RT-4 RT-4 RS-3 RT-4 RT-4 RS-3 RT-4 RT-4 RS-3 B3-1 RT-4 C1-1 RS-3 RT-4 RS-3 RT-4 | 27 NEAR WEST SIDE 27 HUMBOLDT PARK 27 HU | Partially Verified Verified Unverified Unverified Unverified Unverified Verified Unverified Verified Verified Verified | |
| 17-07-327-014-0000 16-11-124-043-0000 16-11-121-007-0000 16-11-131-022-0000 16-11-131-043-0000 16-11-134-007-0000 16-11-104-029-0000 16-11-104-029-0000 16-11-201-009-0000 16-11-201-009-0000 16-11-201-009-0000 16-11-103-018-0000 16-11-108-019-0000 16-11-1108-019-0000 16-11-108-019-0000 16-11-108-019-0000 16-11-108-019-0000 16-11-108-019-0000 16-11-108-019-0000 16-11-108-019-0000 16-11-108-019-0000 16-11-108-019-0000 16-11-108-019-00000 17-05-201-010-0000 | 2011 W WASHINGTON BLVD 506 N MONTICELLO AVE 637 N TRUMBULL AVE 411 N RIDGEWAY AVE 416 N LAWNDALE AVE 428 N TROY ST 549 N LAWNDALE AVE 3738 W HURON ST 726 N HAMLIN AVE 738 N ST LOUIS AVE 500 N CENTRAL PARK AVE 615 N KEDZIE AVE 619 N TROY ST 628 N RIDGEWAY AVE 525 N ALBANY AVE 2943 W FULTON ST 1220 N NORTH BRANCH ST | Owned by City - | RT-4 RT-4 RS-3 RT-4 RS-3 RT-4 RT-4 RS-3 B3-1 RT-4 C1-1 RS-3 RT-4 RS-3 RT-4 RS-3 | 27 NEAR WEST SIDE 27 HUMBOLDT PARK 27 HU | Partially Verified Verified Unverified Unverified Unverified Unverified Verified Unverified | 9/1/1977 |
| 17-07-327-014-0000 16-11-124-043-0000 16-11-121-007-0000 16-11-131-022-0000 16-11-131-043-0000 16-11-131-043-0000 16-11-131-043-0000 16-11-104-029-0000 16-11-104-029-0000 16-11-201-024-0000 16-11-201-024-0000 16-11-201-009-0000 16-12-103-019-0000 16-12-103-019-0000 16-12-103-019-0000 16-12-103-019-0000 16-12-108-012-0000 16-12-108-012-0000 16-12-108-012-0000 16-12-108-012-0000 16-12-108-012-0000 16-12-108-012-0000 16-12-108-012-0000 16-12-108-012-0000 17-05-201-010-00000 17-18-103-023-00000 | 2011 W WASHINGTON BLVD 506 N MONTICELLO AVE 637 N TRUMBULL AVE 411 N RIDGEWAY AVE 416 N LAWNIDALE AVE 428 N TROY ST 549 N LAWNIDALE AVE 7378 W HURON ST 726 N HAMILIN AVE 738 N ST LOUIS AVE 3501 W CHICAGO AVE 600 N CENTRAL PARK AVE 615 N KEDZIE AVE 619 N TROY ST 628 N RIDGEWAY AVE 525 N ALBANY AVE 2943 W FULTON ST 1220 N NORTH BRANCH ST 2059 W MADISON ST | Owned by City - | RT-4 RT-4 RT-4 RT-4 RT-4 RT-4 RT-4 RT-4 | 27 NEAR WEST SIDE 27 HUMBOLDT PARK 27 HAT PARK 27 HUMBOLDT PARK 27 HAT PARK 27 HUMBOLDT PARK 27 HAT PA | Partially Verified Verified Unverified Unverified Unverified Unverified Verified Unverified Verified Verified Verified Verified | - 9/1/1977 |
| 17-07-327-014-0000 16-11-124-043-0000 16-11-131-007-0000 16-11-131-043-0000 16-11-131-043-0000 16-11-131-043-0000 16-11-104-019-0000 16-11-104-029-0000 16-11-104-029-0000 16-11-101-024-0000 16-11-201-024-0000 16-11-201-009-0000 16-11-117-041-0000 16-12-103-019-0000 16-11-114-032-0000 16-12-103-019-0000 16-12-103-019-0000 16-12-103-019-0000 16-12-103-019-0000 16-12-103-019-0000 17-07-327-000000 17-07-327-020-0000 | 2011 W WASHINGTON BLVD 506 M MONTICELLO AVE 637 N TRUMBULL AVE 411 N RIDGEWAY AVE 416 N LAWNDALE AVE 428 N TROY ST 549 N LAWNDALE AVE 3738 W HURON ST 726 N HAMLIN AVE 738 N ST LOUIS AVE 5501 W CHICAGO AVE 600 N CENTRAL PARK AVE 615 N KEDZIE AVE 619 N TROY ST 628 N RIDGEWAY AVE 525 N ALBANY AVE 2943 W FULTON ST 1220 N NORTH BRANCH ST 2059 W MADISON ST 2059 W WADRISON ST 2054 W WARREN BLVD | Owned by City - | RT-4 RT-4 RS-3 RT-4 RT-4 RT-4 RT-4 RT-4 RT-4 RT-6 RT-1 RS-3 RS-1 RT-1 RS-3 RT-4 PMD 3 RT-4 PMD 3 RT-4 | 27 NEAR WEST SIDE 27 HUMBOLDT PARK 27 HU | Partially Verified Verified Unverified Unverified Unverified Unverified Verified Unverified Verified Partially Verified Partially Verified | 9/1/1977 |
| 17-07-327-014-0000 16-11-124-043-0000 16-11-124-043-0000 16-11-131-027-0000 16-11-131-043-0000 16-11-131-043-0000 16-11-104-029-0000 16-11-104-029-0000 16-11-104-029-0000 16-11-201-024-0000 16-11-201-024-0000 16-11-201-024-0000 16-11-117-041-0000 16-12-102-012-0000 16-12-103-019-0000 16-12-103-019-0000 16-12-103-019-0000 16-12-103-019-0000 17-18-103-023-0000 17-05-201-010-0000 17-18-103-023-0000 17-07-327-020-0000 17-18-103-023-0000 17-18-103-023-0000 17-18-103-023-0000 17-18-103-023-0000 | 2011 W WASHINGTON BLVD 506 N MONTICELLO AVE 637 N TRUMBULL AVE 411 N RIDGEWAY AVE 416 N LAWNDALE AVE 428 N TROY ST 549 N LAWNDALE AVE 3738 W HURON ST 726 N HAMILIN AVE 738 N ST LOUIS AVE 615 N KEDZIE AVE 615 N KEDZIE AVE 619 N TROY ST 628 N RIDGEWAY AVE 525 N ALBANY AVE 2943 W FULTON ST 1220 N NORTH BRANCH ST 2054 W WARREN BLVD 2126 W MADISON ST | Owned by City - | RT-4 RT-4 RT-4 RT-4 RT-4 RT-4 RT-4 RT-4 | 27 NEAR WEST SIDE 27 HUMBOLDT PARK 27 HU | Partially Verified Verified Unverified Unverified Unverified Unverified Verified Unverified Verified Unverified Verified Partially Verified Partially Verified | 9/1/1977 |
| 17-07-327-014-0000 16-11-124-043-0000 16-11-131-007-0000 16-11-131-043-0000 16-11-131-043-0000 16-11-131-043-0000 16-11-104-019-0000 16-11-104-029-0000 16-11-104-029-0000 16-11-101-024-0000 16-11-201-024-0000 16-11-201-009-0000 16-11-117-041-0000 16-12-103-019-0000 16-11-114-032-0000 16-12-103-019-0000 16-12-103-019-0000 16-12-103-019-0000 16-12-103-019-0000 16-12-103-019-0000 17-07-327-000000 17-07-327-020-0000 | 2011 W WASHINGTON BLVD 506 M MONTICELLO AVE 637 N TRUMBULL AVE 411 N RIDGEWAY AVE 416 N LAWNDALE AVE 428 N TROY ST 549 N LAWNDALE AVE 3738 W HURON ST 726 N HAMLIN AVE 738 N ST LOUIS AVE 5501 W CHICAGO AVE 600 N CENTRAL PARK AVE 615 N KEDZIE AVE 619 N TROY ST 628 N RIDGEWAY AVE 525 N ALBANY AVE 2943 W FULTON ST 1220 N NORTH BRANCH ST 2059 W MADISON ST 2059 W WADRISON ST 2054 W WARREN BLVD | Owned by City - | RT-4 RT-4 RT-4 RT-4 RT-4 RT-4 RT-4 RT-4 | 27 NEAR WEST SIDE 27 HUMBOLDT PARK 27 HAST RORTH SIDE 27 NEAR WEST SIDE | Partially Verified Verified Unverified Unverified Unverified Unverified Verified Unverified Verified Partially Verified Partially Verified | 9/1/1977 |
| 17-07-327-014-0000 16-11-124-043-0000 16-11-1210-007-0000 16-11-131-043-0000 16-11-131-043-0000 16-11-131-043-0000 16-11-131-043-0000 16-11-104-029-0000 16-11-104-029-0000 16-11-201-024-0000 16-11-201-009-0000 16-11-201-009-0000 16-12-103-019-0000 16-12-103-019-0000 16-12-103-019-0000 16-12-103-019-0000 16-12-103-019-0000 16-17-018-018-018-018-018-018-018-018-018-018 | 2011 W WASHINGTON BLVD 506 N MONTICELLO AVE 637 N TRUMBULL AVE 411 N RIDGEWAY AVE 416 N LAWNIDALE AVE 428 N TROY ST 549 N LAWNIDALE AVE 3738 W HURON ST 726 N HAMILIN AVE 738 N ST LOUIS AVE 3501 W CHICAGO AVE 600 N CENTRAL PARK AVE 615 N KEDZIE AVE 619 N TROY ST 628 N RIDGEWAY AVE 525 N ALBANY AVE 2943 W FULTON ST 1220 N NORTH BRANCH ST 2059 W MADISON ST 2054 W HAMILIN AVE | Owned by City - | RT-4 RT-4 RT-4 RT-4 RT-4 RT-4 RT-4 RT-4 | 27 NEAR WEST SIDE 27 HUMBOLDT PARK 27 HU | Partially Verified Verified Unverified Unverified Unverified Unverified Verified Unverified Verified | 9/1/1977 |
| 17-07-327-014-0000 16-11-124-043-0000 16-11-121-007-0000 16-11-131-022-0000 16-11-131-043-0000 16-11-131-043-0000 16-11-104-029-0000 16-11-104-029-0000 16-11-104-029-0000 16-11-104-029-0000 16-11-101-024-0000 16-11-101-009-0000 16-11-101-009-0000 16-11-114-032-0000 16-12-102-011-00000 16-11-114-032-0000 16-12-108-011-00000 16-12-108-011-00000 17-18-103-023-00000 17-18-103-023-00000 17-18-103-023-00000 17-18-103-023-00000 17-18-103-023-00000 17-18-103-023-00000 17-18-103-023-00000 17-18-103-023-00000 17-18-103-023-00000 17-18-103-023-00000 17-18-103-023-00000 17-18-103-023-00000 17-18-103-023-00000 17-18-103-023-00000 17-18-103-023-0000000000000000000000000000000 | 2011 W WASHINGTON BLVD 506 N MONTICELLO AVE 637 N TRUMBULL AVE 411 N RIDGEWAY AVE 416 N LAWNDALE AVE 428 N TROY ST 549 N LAWNDALE AVE 738 N HAWNDALE AVE 738 N HAWNDALE AVE 738 N ST LOUIS AVE 600 N CENTRAL PARK AVE 615 N KEDZIE AVE 619 N TROY ST 628 N RIDGEWAY AVE 525 N ALBANY AVE 9243 W FULTON ST 1220 N NORTH BRANCH ST 2054 W WADREN BLVD 2126 W MADISON ST 954 N HAMLIN AVE 939 N DRAKE AVE | Owned by City - | RT-4 RT-4 RT-4 RT-4 RT-4 RT-4 RT-4 RT-4 | 27 NEAR WEST SIDE 27 HUMBOLDT PARK 27 NEAR WEST SIDE 27 NEAR WEST SIDE 27 NEAR WEST SIDE 27 HUMBOLDT PARK | Partially Verified Verified Unverified Unverified Unverified Unverified Verified Unverified Verified Verified Verified Verified Verified Unverified Unverified Unverified Unverified Unverified Unverified Unverified Verified Partially Verified Partially Verified Unverified Unverified | 9/1/1977 |
| 17-07-327-014-0000 16-11-124-043-0000 16-11-121-007-0000 16-11-131-022-0000 16-11-131-043-0000 16-11-131-043-0000 16-11-134-007-0000 16-11-104-029-0000 16-11-104-029-0000 16-11-201-024-0000 16-11-201-024-0000 16-11-201-024-0000 16-11-103-019-0000 16-11-111-041-0000 16-11-114-032-0000 16-11-114-032-0000 16-11-114-032-0000 16-11-118-103-0000 17-07-327-020-0000 17-18-103-023-0000 17-07-327-020-0000 17-18-103-049-0000 16-02-310-018-0000 16-02-310-018-0000 16-02-416-007-0000 16-13-111-023-0000 | 2011 W WASHINGTON BLVD 506 N MONTICELLO AVE 637 N TRUMBULL AVE 411 N RIDGEWAY AVE 416 N LAWNDALE AVE 428 N TROY ST 549 N LAWNDALE AVE 3738 W HURON ST 726 N HAMILIN AVE 738 N ST LOUIS AVE 3501 W CHICAGO AVE 615 N KEDZIE AVE 619 N TROY ST 628 N RIDGEWAY AVE 525 N ALBANY AVE 2943 W FULTON ST 1220 N NORTH BRANCH ST 2054 W WARREN BLVD 2126 W MADISON ST 2054 W HAMILIN AVE 939 N DRAKE AVE 2842 W ADAMS ST | Owned by City - | RT-4 RT-4 RT-4 RT-4 RT-4 RT-4 RT-4 RT-4 | 27 NEAR WEST SIDE 27 HUMBOLDT PARK 27 HEAR WEST SIDE 27 NEAR WEST SIDE 27 NEAR WEST SIDE 27 NEAR WEST SIDE 27 HUMBOLDT PARK 27 EAST GARFIELD PARK 27 EAST GARFIELD PARK | Partially Verified Verified Unverified Unverified Unverified Unverified Verified Unverified Unverified Unverified Unverified Unverified Unverified Unverified Unverified Unverified Verified Unverified Verified Verified Unverified Verified Unverified Verified Unverified Verified | 9/1/1977 |
| 17-07-327-014-0000 16-11-124-043-0000 16-11-124-043-0000 16-11-131-022-0000 16-11-131-043-0000 16-11-131-043-0000 16-11-131-043-0000 16-11-104-029-0000 16-11-104-029-0000 16-11-201-009-0000 16-11-201-009-0000 16-11-201-009-0000 16-12-103-019-0000 16-12-103-019-0000 16-12-103-019-0000 16-12-103-019-0000 16-12-103-019-0000 17-05-201-010-0000 17-18-103-023-0000 17-07-327-020-0000 17-18-103-023-0000 17-08-101-09-0000 16-02-320-018-0000 16-02-320-018-0000 16-02-320-018-0000 16-03-11-11-03-00000 16-03-11-11-03-00000 16-03-11-11-03-00000 16-03-11-11-03-00000 16-03-11-11-03-00000 16-03-11-11-03-00000 16-03-11-11-03-00000 16-03-11-11-03-00000 16-03-11-11-03-00000 | 2011 W WASHINGTON BLVD 506 N MONTICELLO AVE 637 N TRUMBULL AVE 411 N RIDGEWAY AVE 416 N LAWNIDALE AVE 428 N TROY ST 549 N LAWNIDALE AVE 3738 W HURON ST 726 N HAMILIN AVE 738 N ST LOUIS AVE 3501 W CHICAGO AVE 600 N CENTRAL PARK AVE 615 N KEDZIE AVE 619 N TROY ST 628 N RIDGEWAY AVE 525 N ALBANY AVE 2943 W FULTON ST 1220 N NORTH BRANCH ST 2059 W MADISON ST 2054 W WARREN BLVD 2126 W MADISON ST 954 N HAMILIN AVE 939 N DRAKE AVE 8482 W ADAMS ST 2945 W JACKSON BLVD | Owned by City Y Owned by City Y Owned by City - | RT-4 RT-4 RT-4 RT-4 RT-4 RT-4 RT-4 RT-4 | 27 NEAR WEST SIDE 27 HUMBOLDT PARK 27 HOMBOLDT PARK 27 HOMBOLDT PARK 27 NEAR WEST SIDE 27 NEAR WEST SIDE 27 NEAR WEST SIDE 27 NEAR WEST SIDE 27 HUMBOLDT PARK 27 HAMBOLDT PARK 2 | Partially Verified Verified Unverified Verified | 9/1/1977 |
| 17-07-327-014-0000 16-11-124-043-0000 16-11-124-043-0000 16-11-131-022-0000 16-11-131-043-0000 16-11-131-043-0000 16-11-131-043-0000 16-11-104-029-0000 16-11-104-029-0000 16-11-201-009-0000 16-11-201-009-0000 16-11-201-009-0000 16-12-103-019-0000 16-12-103-019-0000 16-12-103-019-0000 16-12-103-019-0000 16-12-103-019-0000 16-13-103-009-0000 17-07-327-020-0000 17-08-201-010-0000 17-08-101-00000 16-02-320-018-0000 16-02-320-018-0000 16-03-103-008-0000 16-13-103-008-0000 16-13-103-008-0000 16-13-103-008-0000 16-13-103-008-0000 16-13-103-008-0000 16-13-103-008-0000 16-13-103-008-0000 16-13-103-008-0000 | 2011 W WASHINGTON BLVD 506 N MONTICELLO AVE 637 N TRUMBULL AVE 411 N RIDGEWAY AVE 416 N LAWNIDALE AVE 428 N TROY ST 549 N LAWNIDALE AVE 3738 W HURON ST 726 N HAMILIN AVE 738 N ST LOUIS AVE 3501 W CHICAGO AVE 600 N CENTRAL PARK AVE 615 N KEDZIE AVE 619 N TROY ST 628 N RIDGEWAY AVE 525 N ALBANY AVE 2943 W FULTON ST 2059 W MADISON ST 2054 W WARREN BLVD 2126 W MADISON ST 2954 N HAMILIN AVE 939 N DRAKE AVE 8842 W ADAMS ST 2945 W MADISON ST 2929 W MADISON ST 2927 W MADISON ST 2927 W MADISON ST 2927 W MADISON ST 2927 W MADISON ST | Owned by City Y Owned by City Y Owned by City - | RT-4 RT-4 RT-4 RT-4 RT-4 RT-4 RT-4 RT-4 | 27 NEAR WEST SIDE 27 HUMBOLDT PARK 27 HOMROLDT PARK 27 HOMROLDT PARK 27 NEAR WEST SIDE 27 HUMBOLDT PARK 27 HUMBOLDT PARK 27 HUMBOLDT PARK 27 HAST GARFIELD PARK 27 EAST GA | Partially Verified Verified Unverified Verified Verified Verified Verified Verified Unverified | 9/1/1977 |
| 17-07-327-014-0000 16-11-124-043-0000 16-11-124-043-0000 16-11-131-022-0000 16-11-131-043-0000 16-11-131-043-0000 16-11-104-029-0000 16-11-104-029-0000 16-11-104-029-0000 16-11-201-024-0000 16-11-201-024-0000 16-11-201-024-0000 16-11-103-019-0000 16-11-103-019-0000 16-11-103-019-0000 16-11-103-019-0000 16-11-103-019-0000 17-18-103-0000 17-07-327-020-0000 17-18-103-023-0000 17-07-327-020-0000 16-13-110-049-0000 16-13-110-049-0000 16-13-111-03-0000 16-13-111-03-0000 16-13-111-03-00000 16-13-110-0000000 16-13-110-000000000000000000000000000000 | 2011 W WASHINGTON BLVD 506 M MONTICELLO AVE 637 N TRUMBULL AVE 411 N RIDGEWAY AVE 416 N LAWNDALE AVE 428 N TROY ST 549 N LAWNDALE AVE 3738 W HURON ST 726 N HAMLIN AVE 738 N ST LOUIS AVE 63501 W CHICAGO AVE 600 N CENTRAL PARK AVE 615 N KEDZIE AVE 619 N TROY ST 628 N RIDGEWAY AVE 525 N ALBANY AVE 525 N ALBANY AVE 526 N ALBANY AVE 527 N WADISON ST 10204 W WARREN BLVD 2126 W MADISON ST 939 N DRAKE AVE 2842 W ADAMS ST 2945 W JACKSON BLVD 2929 W MADISON ST | Owned by City - | RT-4 RT-4 RT-4 RS-3 RT-4 RT-4 RS-3 RT-4 RT-4 RS-3 B3-1 RT-4 RS-3 RT-4 PMD 3 B1-3 RT-4 B1-3 RS-3 RS-3 RT-4 RT-4 RT-3 RS-3 RT-4 RT-4 RT-2 RT-4 RT-3 RS-3 RT-4 RT-4 RT-3 RS-3 RT-4 RT-4 RT-4 RT-4 RT-4 RT-4 RT-4 RT-4 | 27 NEAR WEST SIDE 27 HUMBOLDT PARK 27 HEAR WEST SIDE 27 NEAR WEST SIDE 27 NEAR WEST SIDE 27 HUMBOLDT PARK 27 HUMBOLDT PARK 27 EAST GARFIELD PARK | Partially Verified Verified Unverified Unverified Unverified Unverified Verified Unverified Verified Verified Verified Verified Verified Verified Verified Verified Verified Unverified Verified Unverified Verified Verified Unverified | 9/1/1977 |
| 17-07-327-014-0000 16-11-124-043-0000 16-11-124-043-0000 16-11-131-022-0000 16-11-131-022-0000 16-11-131-043-0000 16-11-131-043-0000 16-11-104-029-0000 16-11-104-029-0000 16-11-201-024-0000 16-11-201-024-0000 16-11-201-024-0000 16-11-201-024-0000 16-11-103-019-0000 16-11-103-019-0000 16-11-103-019-0000 16-11-103-019-0000 16-11-114-032-0000 16-11-114-032-0000 17-18-103-0000 17-18-103-0000 17-18-103-0000 16-13-103-0000 16-13-110-00000 16-13-110-00000 16-13-110-00000 16-13-110-00000 16-13-103-00000 16-13-103-000000 16-13-103-00000000 16-13-103-000000000000000000000000000000 | 2011 W WASHINGTON BLVD 506 N MONTICELLO AVE 637 N TRUMBULL AVE 411 N RIDGEWAY AVE 416 N LAWNDALE AVE 428 N TROY ST 549 N LAWNDALE AVE 3738 W HURON ST 726 N HAMILIN AVE 738 N ST LOUIS AVE 615 N KEDZIE AVE 619 N TROY ST 628 N RIDGEWAY AVE 525 N ALBANY AVE 2943 W FULTON ST 1220 N NORTH BRANCH ST 2054 W WARREN BLVD 2126 W MADISON ST 2954 W HAMILIN AVE 2842 W JACKSON BLVD 2929 W MADISON ST 2954 W JACKSON BLVD 2929 W MADISON ST 2925 W MADISON ST 2927 W MADISON ST 2925 W MADISON ST | Owned by City - | RT-4 RT-4 RT-4 RT-4 RT-4 RT-4 RS-3 RT-4 RT-4 RS-3 B3-1 RT-4 C1-1 RS-3 RT-4 RS-3 RT-4 RS-3 RT-4 RS-3 RT-4 RT-4 C1-1 RS-3 RT-4 RT-4 C1-2 C1-2 RT-4 RT-4 RT-4 RT-4 RT-4 RT-4 RT-4 RT-4 | 27 NEAR WEST SIDE 27 HUMBOLDT PARK 27 EAST GARTIELD PARK 27 EAST GARTIELD PARK 27 HUMBOLDT PARK 27 EAST GARTIELD PARK 27 EAST | Partially Verified Verified Unverified Verified Unverified Verified Verified Verified Verified Unverified | 9/1/1977 |
| 17-07-327-014-0000 16-11-124-043-0000 16-11-124-043-0000 16-11-131-043-0000 16-11-131-043-0000 16-11-131-043-0000 16-11-131-043-0000 16-11-104-029-0000 16-11-104-029-0000 16-11-201-009-0000 16-11-201-009-0000 16-11-201-009-0000 16-12-103-019-0000 16-12-103-019-0000 16-12-103-019-0000 16-12-103-019-0000 16-12-103-019-0000 16-12-103-019-0000 16-12-104-0000 17-05-201-010-0000 17-05-201-010-0000 17-05-201-010-0000 17-05-201-010-0000 16-13-110-00000 16-02-320-018-0000 16-02-320-018-0000 16-13-110-00000 16-13-110-00000 16-13-110-000000 16-13-103-009-0000 16-13-103-009-0000 16-13-103-009-0000 16-13-103-009-0000 16-13-103-009-0000 16-13-103-000000 16-13-103-0000000 16-13-103-00000000 16-13-103-000000000000000000000000000000 | 2011 W WASHINGTON BLVD 506 N MONTICELLO AVE 637 N TRUMBULL AVE 411 N RIDGEWAY AVE 416 N LAWNIDALE AVE 428 N TROY ST 549 N LAWNIDALE AVE 3738 W HURON ST 726 N HAMILIN AVE 738 N ST LOUIS AVE 6301 N CHITARL PARK AVE 615 N KEDZIE AVE 619 N TROY ST 628 N RIDGEWAY AVE 525 N ALBANY AVE 2943 W FULTON ST 2059 W MADISON ST 2054 W WARREN BLVD 2126 W MADISON ST 939 N DRAKE AVE 838 N PORAKE AVE 939 N DRAKE AVE 939 N DRAKE AVE 2929 W MADISON ST 2927 W MADISON ST 2925 W MADISON ST | Owned by City | RT-4 RT-4 RT-4 RT-4 RT-4 RT-4 RT-4 RT-4 | 27 NEAR WEST SIDE 27 HUMBOLDT PARK 27 EAST GARFIELD PARK 27 NEAR WEST SIDE 27 NEAR WEST SIDE 27 NEAR WEST SIDE 27 NEAR WEST SIDE 27 HUMBOLDT PARK 27 HUMBOLDT PARK 27 EAST GARFIELD PARK 27 NEAR WEST SIDE 27 REAR GARFIELD PARK 27 NEAR WEST SIDE | Partially Verified Verified Unverified Verified Verified Verified Verified Unverified | 9/1/1977 |
| 17-07-327-014-0000 16-11-124-043-0000 16-11-121-007-0000 16-11-131-022-0000 16-11-131-022-0000 16-11-131-023-0000 16-11-103-028-0000 16-11-103-028-0000 16-11-103-028-0000 16-11-101-009-0000 16-11-101-009-0000 16-11-117-041-0000 16-11-101-009-0000 16-11-117-041-0000 16-11-108-019-0000 16-11-118-019-0000 16-11-118-019-0000 16-11-118-019-0000 16-11-118-019-0000 16-119-009-0000 17-18-103-019-0000 17-18-103-019-0000 16-11-1103-019-0000 16-11-1103-019-0000 16-11-1103-019-0000 16-11-1103-019-0000 16-11-1103-019-0000 16-11-1103-019-0000 16-11-1103-019-0000 16-11-1103-019-0000 16-11-1103-019-0000 16-11-1103-019-0000 16-11-1103-019-0000 16-11-1103-019-0000 16-11-1103-019-0000 16-11-1103-019-0000 16-11-1103-019-0000 16-11-1103-019-0000 16-11-1103-019-0000 16-11-1103-019-0000 16-11-1103-019-0000 16-11-110-002-0000 16-11-110-002-0000 16-11-110-002-0000 | 2011 W WASHINGTON BLVD 506 M MONTICELLO AVE 637 N TRUMBULL AVE 411 N RIDGEWAY AVE 416 N LAWNDALE AVE 428 N TROY ST 549 N LAWNDALE AVE 3738 W HURON ST 726 N HAMLIN AVE 738 N ST LOUIS AVE 610 N CENTRAL PARK AVE 615 N KEDZIE AVE 619 N TROY ST 628 N RIDGEWAY AVE 525 N ALBANY AVE 525 N ALBANY AVE 526 N ALBANY AVE 527 N WADISON ST 528 W MADISON ST 5294 W WAREN BLVD 5216 W MADISON ST 5294 W MADISON ST 5294 W MADISON ST 5294 W MADISON ST 5295 W MADISON ST 5292 W MADISON ST 5292 W MADISON ST 5292 W MADISON ST 5293 W DARKE AVE 5284 W MADISON ST 5292 S W MADISON ST 5293 W DARKE AVE 5284 W WADKEN BLVD 5295 W MADISON ST 5292 W MADISON ST 5292 S W MADISON ST 5292 W WARREN BLVD 127 S SACRAMENTO BLVD 1449 W MONROE ST | Owned by City - | RT-4 RT-4 RT-4 RT-4 RT-4 RT-4 RS-3 RT-4 RT-4 RS-3 B3-1 RT-4 RS-3 RT-4 RS-3 RT-4 RS-3 RT-4 RS-3 RT-4 RS-3 RT-4 RT-4 RS-3 RT-4 RT-2 RT-4 RT-4 RT-4 RT-4 RT-4 RT-4 RT-4 RT-4 | 27 NEAR WEST SIDE 27 HUMBOLDT PARK 27 HOMBOLDT PARK 27 NEAR WEST SIDE 27 NEAR WEST SIDE 27 NEAR WEST SIDE 27 HUMBOLDT PARK 27 EAST GARFIELD PARK 27 EAST G | Partially Verified Verified Unverified Unverified Unverified Unverified Unverified Verified Unverified Verified Verified Verified Verified Verified Verified Verified Unverified | 9/1/1977 |
| 17-07-327-014-0000 16-11-124-043-0000 16-11-124-043-0000 16-11-131-022-0000 16-11-131-022-0000 16-11-131-043-0000 16-11-131-043-0000 16-11-104-029-0000 16-11-104-029-0000 16-11-201-024-0000 16-11-201-024-0000 16-11-201-024-0000 16-11-104-019-0000 16-11-104-019-0000 16-11-103-019-0000 16-11-103-019-0000 16-11-114-032-0000 16-11-114-032-0000 17-18-103-0010-0000 17-18-103-0010-0000 17-18-103-0010-0000 17-18-103-0010-0000 16-13-110-00000 16-13-110-00000 16-13-110-00000 16-13-103-009-0000 16-13-103-009-0000 16-13-103-009-0000 16-13-110-00000 16-13-110-00000 16-13-110-000000 16-13-110-000000 16-13-110-000000 16-13-110-000000 16-13-110-000000 16-13-110-0000000 16-13-110-0000000 16-13-110-000000000000000000000000000000 | 2011 W WASHINGTON BLVD 506 N MONTICELLO AVE 637 N TRUMBULL AVE 411 N RIDGEWAY AVE 416 N LAWNDALE AVE 428 N TROY ST 549 N LAWNDALE AVE 3738 W HURON ST 726 N HAMILIN AVE 738 N ST LOUIS AVE 615 N KEDZIE AVE 619 N TROY ST 628 N RIDGEWAY AVE 525 N ALBANY AVE 2243 W FULTON ST 1220 N NORTH BRANCH ST 2054 W WARREN BLVD 2126 W MADISON ST 2054 W WARREN BLVD 2126 W MADISON ST 2945 W JACKSON BLVD 2929 W MADISON ST 2929 SW MADISON ST 2929 SW MADISON ST 2925 W MADISON ST 2555 W MADISON ST 2555 W MADISON ST 2555 W MADISON ST | Owned by City | RT-4 RT-4 RT-4 RT-4 RT-4 RT-4 RS-3 RT-4 RT-4 RS-3 B3-1 RT-4 RS-3 RT-4 RS-3 RT-4 RS-3 RT-4 RS-3 RT-4 RS-3 RT-4 RT-1 RS-3 RT-4 RT-1 RS-3 RT-1 RS-3 RT-1 RS-3 RT-1 RT-1 RS-3 RT-1 RT-1 RS-3 RT-1 RT-1 RS-3 RT-1 RT-1 RT-1 RT-1 RT-1 RT-1 RT-1 RT-1 | 27 NEAR WEST SIDE 27 HUMBOLDT PARK 27 HEAR WEST SIDE 27 NEAR WEST SIDE 27 NEAR WEST SIDE 27 HUMBOLDT PARK 27 EAST GARFIELD PARK 27 NEAR WEST SIDE 27 NEAR WEST SIDE 27 NEAR WEST SIDE 27 NEAR WEST SIDE | Partially Verified Verified Unverified Verified Verified Verified Verified Unverified | 9/1/1977 |
| 17-07-327-014-0000 16-11-124-043-0000 16-11-124-007-0000 16-11-131-022-0000 16-11-131-023-0000 16-11-131-043-0000 16-11-104-029-0000 16-11-104-029-0000 16-11-104-029-0000 16-11-104-029-0000 16-11-104-009-0000 16-11-104-009-0000 16-11-104-009-0000 16-11-102-012-0000 16-12-102-011-00000 16-12-102-011-00000 16-12-103-011-00000 16-12-103-011-00000 17-18-103-023-00000 17-18-103-023-00000 17-18-103-023-00000 17-18-103-003-00000 16-13-111-023-00000 16-13-111-023-00000 16-13-111-023-00000 16-13-113-03-0000000 16-13-111-03-000000000000000000000000000 | 2011 W WASHINGTON BLVD 506 M MONTICELLO AVE 637 N TRUMBULL AVE 411 N RIDGEWAY AVE 416 N LAWNDALE AVE 428 N TROY ST 549 N LAWNDALE AVE 738 N HAWNDALE AVE 738 N HAWNDALE AVE 738 N ST LOUIS AVE 600 N CENTRAL PARK AVE 615 N KEDZIE AVE 619 N TROY ST 628 N RIDGEWAY AVE 525 N ALBANY AVE 2933 W FULTON ST 1220 N NORTH BRANCH ST 2059 W MADISON ST 2054 W WARREN BLVD 2126 W MADISON ST 2937 W MADISON ST 2927 W MADISON ST 2938 W WARREN BLVD 127 S SACRAMENTO BLVD 1449 W MARREN BLVD 127 S SACRAMENTO BLVD 1449 W MONROE ST 2555 W MADISON ST 2533 W MADISON ST 2533 W MADISON ST | Owned by City | RT-4 RT-4 RT-4 RT-4 RT-4 RS-3 RT-4 RT-4 RT-4 RS-3 RT-4 RT-4 C1-1 RS-3 RT-4 PMD 3 RT-4 PMD 3 RT-4 PMD 3 RT-4 RS-3 RT-4 RS-3 RT-4 RT-4 RS-3 RT-4 RT-4 RT-4 RT-4 RT-4 RT-4 RT-4 RT-4 | 27 NEAR WEST SIDE 27 HUMBOLDT PARK 27 HAST SIDE 27 NEAR WEST SIDE 27 NEAR WEST SIDE 27 NEAR WEST SIDE 27 HUMBOLDT PARK 27 EAST GARFIELD PARK 27 NEAR WEST SIDE 27 NEAR W | Partially Verified Verified Unverified | 9/1/1977 |
| 17-07-327-014-0000 16-11-124-043-0000 16-11-121-007-0000 16-11-131-022-0000 16-11-131-022-0000 16-11-131-023-0000 16-11-103-028-0000 16-11-103-028-0000 16-11-103-028-0000 16-11-201-009-0000 16-11-201-009-0000 16-11-102-012-0000 16-11-103-028-0000 16-11-103-028-0000 16-11-103-028-0000 16-11-103-00000 16-11-114-032-0000 16-11-108-012-0000 16-11-114-032-0000 16-11-114-032-0000 17-18-103-023-0000 17-18-103-023-0000 17-18-103-03-0000 16-13-111-03-0000 16-13-111-03-00000 16-13-111-03-00000 16-13-111-03-00000 16-13-111-03-000000 16-13-111-03-000000 16-13-103-001-00000 16-13-103-001-00000 16-13-103-001-00000 16-13-103-001-00000 16-13-103-001-00000 16-13-103-001-00000 16-13-103-001-00000 16-13-103-001-00000 16-13-103-001-00000 16-13-103-001-00000 16-13-103-001-00000 16-13-103-001-00000 16-13-103-001-00000 16-13-103-001-00000 16-13-202-00000000 16-13-202-00000000000000000000000000000000 | 2011 W WASHINGTON BLVD 506 M MONTICELLO AVE 637 N TRUMBULL AVE 411 N RIDGEWAY AVE 416 N LAWNDALE AVE 428 N TROY ST 549 N LAWNDALE AVE 738 W HURON ST 726 N HAMLIN AVE 738 N ST LOUIS AVE 600 N CENTRAL PARK AVE 615 N KEDZIE AVE 619 N TROY ST 628 N RIDGEWAY AVE 525 N ALBANY AVE 525 N ALBANY AVE 526 N ALBANY AVE 527 N WADISON ST 528 W MADISON ST 5294 W WADISON ST 5294 W MADISON ST 5294 W MADISON ST 5295 W MADISON ST 5292 W MADISON ST 5293 W MADISON ST 5292 W MADISON ST 5293 W WADISON ST 5293 W WADISON ST 5293 W WADISON ST 5292 W MADISON ST 5293 W WADISON ST 5293 W WADISON ST 5293 W WARER BLVD 127 S SACRAMENTO BLVD 127 S SACRAMENTO BLVD 127 S SACRAMENTO BLVD 1275 SACRAMENTO BLVD 12555 W MADISON ST 52533 W MADISON ST 52533 W MADISON ST | Owned by City - | RT-4 RT-4 RT-4 RS-3 RT-4 RT-4 RS-3 RT-4 RT-4 RS-3 RT-4 C1-1 RS-3 RT-4 RT-4 RS-3 RT-4 RT-4 RS-3 RT-4 RT-4 RT-4 RT-4 RT-4 RT-4 RT-4 RT-4 | 27 NEAR WEST SIDE 27 HUMBOLDT PARK 27 NEAR WEST SIDE 27 NEAR WEST SIDE 27 NEAR WEST SIDE 27 HUMBOLDT PARK 27 EAST GARFIELD PARK 27 NEAR WEST SIDE | Partially Verified Verified Unverified | 9/1/1977 |
| 17-07-327-014-0000 16-11-124-043-0000 16-11-124-043-0000 16-11-131-022-0000 16-11-131-022-0000 16-11-131-043-0000 16-11-134-043-0000 16-11-104-029-0000 16-11-104-029-0000 16-11-201-024-0000 16-11-201-024-0000 16-11-201-024-0000 16-11-201-024-0000 16-11-103-019-0000 16-11-103-019-0000 16-11-103-019-0000 16-11-103-019-0000 16-11-103-019-0000 17-18-103-0000 17-18-103-0000 17-18-103-0000 17-18-103-0000 16-13-103-0000 16-13-103-0000 16-13-103-00000 16-13-103-00000 16-13-103-00000 16-13-103-00000 16-13-103-000000 16-13-103-009-0000 16-13-103-009-0000 16-13-103-009-0000 16-13-103-009-0000 16-13-103-009-0000 16-13-103-009-0000 16-13-103-009-0000 16-13-103-009-0000 16-13-103-009-0000 16-13-103-009-0000 16-13-103-009-0000 16-13-103-009-0000 16-13-103-009-0000 16-13-103-009-0000 16-13-103-009-0000 16-13-103-009-0000 16-13-103-009-0000 16-13-103-009-0000 16-13-103-009-0000 16-13-103-009-0000 16-13-103-009-0000 16-13-103-009-0000 16-13-103-009-0000 16-13-103-009-0000 16-13-103-009-0000 16-13-103-009-0000 16-13-103-009-0000 16-13-103-009-0000 | 2011 W WASHINGTON BLVD 506 N MONTICELLO AVE 637 N TRUMBULL AVE 411 N RIDGEWAY AVE 416 N LAWNDALE AVE 428 N TROY ST 549 N LAWNDALE AVE 3738 W HURON ST 726 N HAMILIN AVE 738 N ST LOUIS AVE 3501 W CHICAGO AVE 615 N KEDZIE AVE 619 N TROY ST 628 N RIDGEWAY AVE 225 N ALBANY AVE 2243 W FULTON ST 1220 N NORTH BRANCH ST 2059 W MADISON ST 2054 W WARREN BLVD 2126 W MADISON ST 2945 W JACKSON BLVD 2929 W MADISON ST 2927 W MADISON ST 2927 W MADISON ST 2927 W MADISON ST 2928 W MADISON ST 2928 W MADISON ST 2928 W MADISON ST 2929 W MADISON ST 2929 W MADISON ST 2929 W MADISON ST 2925 W MADISON ST 2553 W MADISON ST 2553 W MADISON ST 2855 W LAKE ST 2432 W MADISON ST | Owned by City | RT-4 RT-4 RT-4 RT-4 RT-4 RT-4 RT-4 RT-4 | 27 NEAR WEST SIDE 27 HUMBOLDT PARK 27 EAST GARTIELD PARK 27 HUMBOLDT PARK 27 HUMBOLDT PARK 27 HUMBOLDT PARK 27 TEAST GARRIELD PARK 27 EAST GARRIELD PARK 27 NEAR WEST SIDE 27 EAST GARRIELD PARK 27 NEAR WEST SIDE 27 NEAR WEST SIDE 27 EAST GARRIELD PARK 27 NEAR WEST | Partially Verified Verified Unverified Verified Unverified | 9/1/1977 |
| 17-07-327-014-0000 16-11-124-043-0000 16-11-121-007-0000 16-11-131-022-0000 16-11-131-022-0000 16-11-131-043-0000 16-11-104-029-0000 16-11-104-029-0000 16-11-104-029-0000 16-11-104-029-0000 16-11-104-009-0000 16-11-101-009-0000 16-11-101-009-0000 16-11-102-012-00000 16-11-104-00000 16-11-104-00000 16-11-108-011-00000 16-11-108-011-00000 17-18-103-003-00000 17-18-103-003-00000 17-18-103-003-00000 17-18-103-003-00000 16-13-111-003-00000 16-13-111-003-00000 16-13-111-003-00000 16-13-111-003-00000 16-13-111-003-00000 16-13-111-003-00000 16-13-111-003-00000 16-13-111-003-00000 16-13-111-003-00000 16-13-111-003-00000 16-13-111-003-000000 16-13-111-003-000000 16-13-111-003-000000 16-13-111-003-000000000 16-13-103-009-0000000000000000000000000000 | 2011 W WASHINGTON BLVD 506 M MONTICELLO AVE 637 N TRUMBULL AVE 411 N RIDGEWAY AVE 416 N LAWNDALE AVE 428 N TROY ST 549 N LAWNDALE AVE 3738 W HURON ST 726 N HAMLIN AVE 738 N ST LOUIS AVE 600 N CENTRAL PARK AVE 615 N KEDZIE AVE 619 N TROY ST 628 N RIDGEWAY AVE 525 N ALBANY AVE 525 N ALBANY AVE 526 N WADISON ST 1220 N NORTH BRANCH ST 12054 W WADREN BLVD 1216 W MADISON ST 954 N HAMLIN AVE 939 N DRAKE AVE 2842 W ADAMS ST 2927 W MADISON ST 2927 W MADISON ST 2927 W MADISON ST 2928 W MADISON ST 2927 W MADISON ST 2938 N DRAKE AVE 2842 W ADAMS ST 2927 W MADISON ST 2925 W MADISON ST 2925 W MADISON ST 2925 W MADISON ST 2555 W MADISON ST 2553 W WARREN BLVD 127 S SACRAMENTO BLVD 149 W MONROE ST 2555 W MADISON ST 2533 W MADISON ST 2533 W MADISON ST 2533 W MADISON ST 2555 W MADISON ST 2553 W MADISON ST 2555 W RANDISON ST 2555 W MADISON ST 2555 W RANDISON ST 2555 W RANDISON ST 2555 W MADISON ST 2555 W RANDISON ST 2555 W RANDISON ST 2549 W WILCOX ST | Owned by City | RT-4 RT-4 RT-4 RT-4 RT-4 RS-3 RT-4 RT-4 RS-3 RT-4 RT-4 RS-3 RT-4 RS-3 RT-4 PMD 3 RT-4 PMD 3 RT-4 RS-3 RT-4 PMD 3 RT-4 RT-4 RS-3 RT-4 RT-4 RT-4 RT-4 RT-4 RT-4 RT-4 RT-4 | 27 NEAR WEST SIDE 27 HUMBOLDT PARK 27 HAST SIDE 27 NEAR WEST SIDE 27 NEAR WEST SIDE 27 NEAR WEST SIDE 27 NEAR WEST SIDE 27 HUMBOLDT PARK 27 EAST GARFIELD PARK 28 FAST GARFIELD PARK 29 EAST GARFIELD PARK 20 EAST GARFIELD PARK 21 EAST GARFIELD PARK 22 EAST GARFIELD PARK 23 EAST GARFIELD PARK 24 EAST GARFIELD PARK 25 EAST GARFIELD PARK 26 NEAR WEST SIDE 27 NEAR WEST SIDE 28 NEAR WEST SIDE 27 NEAR WEST SIDE 27 NEAR WEST SIDE 28 NEAR WEST SIDE 27 NEAR WEST SIDE 28 NEAR WEST SIDE 29 NEAR WEST SIDE 27 NEAR WEST SIDE 27 NEAR WEST SIDE 28 NEAR WEST SIDE 28 NEAR WEST SIDE 28 NEAR WEST SIDE 29 NEAR WEST SIDE 27 NEAR WEST SIDE 28 NEAR WEST SIDE 29 NEAR WEST SIDE 27 NEAR WEST SIDE 27 NEAR WEST SIDE 28 NEAR WEST SIDE 29 NEAR WEST SIDE 27 NEAR W | Partially Verified Verified Unverified | 9/1/1977 |
| 17-07-327-014-0000 16-11-124-043-0000 16-11-124-043-0000 16-11-131-022-0000 16-11-131-022-0000 16-11-131-043-0000 16-11-134-043-0000 16-11-104-029-0000 16-11-104-029-0000 16-11-201-024-0000 16-11-201-024-0000 16-11-201-024-0000 16-11-201-024-0000 16-11-103-019-0000 16-11-103-019-0000 16-11-103-019-0000 16-11-103-019-0000 16-11-103-019-0000 17-18-103-0000 17-18-103-0000 17-18-103-0000 17-18-103-0000 16-13-103-0000 16-13-103-0000 16-13-103-00000 16-13-103-00000 16-13-103-00000 16-13-103-00000 16-13-103-000000 16-13-103-009-0000 16-13-103-009-0000 16-13-103-009-0000 16-13-103-009-0000 16-13-103-009-0000 16-13-103-009-0000 16-13-103-009-0000 16-13-103-009-0000 16-13-103-009-0000 16-13-103-009-0000 16-13-103-009-0000 16-13-103-009-0000 16-13-103-009-0000 16-13-103-009-0000 16-13-103-009-0000 16-13-103-009-0000 16-13-103-009-0000 16-13-103-009-0000 16-13-103-009-0000 16-13-103-009-0000 16-13-103-009-0000 16-13-103-009-0000 16-13-103-009-0000 16-13-103-009-0000 16-13-103-009-0000 16-13-103-009-0000 16-13-103-009-0000 16-13-103-009-0000 | 2011 W WASHINGTON BLVD 506 N MONTICELLO AVE 637 N TRUMBULL AVE 411 N RIDGEWAY AVE 416 N LAWNDALE AVE 428 N TROY ST 549 N LAWNDALE AVE 3738 W HURON ST 726 N HAMILIN AVE 738 N ST LOUIS AVE 3501 W CHICAGO AVE 615 N KEDZIE AVE 619 N TROY ST 628 N RIDGEWAY AVE 225 N ALBANY AVE 2243 W FULTON ST 1220 N NORTH BRANCH ST 2059 W MADISON ST 2054 W WARREN BLVD 2126 W MADISON ST 2945 W JACKSON BLVD 2929 W MADISON ST 2927 W MADISON ST 2927 W MADISON ST 2927 W MADISON ST 2928 W MADISON ST 2928 W MADISON ST 2928 W MADISON ST 2929 W MADISON ST 2929 W MADISON ST 2929 W MADISON ST 2925 W MADISON ST 2553 W MADISON ST 2553 W MADISON ST 2855 W LAKE ST 2432 W MADISON ST | Owned by City | RT-4 RT-4 RT-4 RT-4 RT-4 RT-4 RT-4 RT-4 | 27 NEAR WEST SIDE 27 HUMBOLDT PARK 27 EAST GARTIELD PARK 27 HUMBOLDT PARK 27 HUMBOLDT PARK 27 HUMBOLDT PARK 27 TEAST GARRIELD PARK 27 EAST GARRIELD PARK 27 NEAR WEST SIDE 27 EAST GARRIELD PARK 27 NEAR WEST SIDE 27 NEAR WEST SIDE 27 EAST GARRIELD PARK 27 NEAR WEST | Partially Verified Verified Unverified Verified Unverified | 9/1/1977 |
| 17-07-327-014-0000 16-11-124-043-0000 16-11-124-043-0000 16-11-131-022-0000 16-11-131-022-0000 16-11-131-043-0000 16-11-134-043-0000 16-11-104-029-0000 16-11-104-029-0000 16-11-104-029-0000 16-11-201-024-0000 16-11-201-024-0000 16-11-201-024-0000 16-11-104-019-0000 16-11-104-019-0000 16-11-104-019-0000 16-11-104-019-0000 16-11-104-019-0000 16-11-104-019-0000 16-11-104-019-0000 16-11-104-019-0000 17-18-103-009-0000 17-18-103-009-0000 16-13-103-009-0000 16-13-103-009-0000 16-13-103-009-0000 16-13-103-009-0000 16-13-103-009-0000 16-13-103-009-0000 16-13-103-009-0000 16-13-103-009-0000 16-13-103-009-0000 16-13-103-009-0000 16-13-103-009-0000 16-13-103-009-0000 16-13-103-009-0000 16-13-103-009-0000 16-13-103-009-0000 16-13-103-009-0000 16-13-103-009-0000 16-13-103-009-0000 16-13-103-009-0000 16-13-103-009-0000 16-13-103-009-0000 16-13-108-013-0000 16-13-108-013-0000 | 2011 W WASHINGTON BLVD 506 N MONTICELLO AVE 637 N TRUMBULL AVE 411 N RIDGEWAY AVE 416 N LAWNDALE AVE 428 N TROY ST 549 N LAWNDALE AVE 738 N HAWNDALE AVE 738 N HAWNDALE AVE 738 N ST LOUIS AVE 615 N KEDZIE AVE 615 N KEDZIE AVE 619 N TROY ST 628 N RIDGEWAY AVE 525 N ALBANY AVE 525 N ALBANY AVE 526 N ALBANY AVE 527 N WADISON ST 1020 N WADISON ST 1020 W MADISON ST 1021 W MADISON ST 1024 W WAREN BLVD 1021 W MADISON ST 1024 W WAREN BLVD 1029 W MADISON ST 1025 W MADISON ST 1026 W LAKE ST 1026 W LAKE ST | Owned by City | RT-4 RT-4 RT-4 RT-4 RT-4 RT-4 RS-3 RT-4 RT-4 RS-3 RT-4 C1-1 RS-3 RT-4 RS-3 RT-4 RS-3 RT-4 RS-3 RT-4 RT-2 C1-2 C1-2 C1-2 C1-2 C1-2 C1-2 C1-2 C1 | 27 NEAR WEST SIDE 27 HUMBOLDT PARK 27 HOMBOLDT PARK 27 EAST GARFIELD PARK 27 HUMBOLDT PARK 27 EAST GARRIELD PAR | Partially Verified Verified Unverified | 9/1/1977 |
| 17-07-327-014-0000 16-11-124-043-0000 16-11-124-043-0000 16-11-131-022-0000 16-11-131-022-0000 16-11-131-023-0000 16-11-104-029-0000 16-11-104-029-0000 16-11-104-029-0000 16-11-201-009-0000 16-11-201-009-0000 16-11-104-010000 16-11-102-012-00000 16-11-110-0000000 16-11-114-032-00000 16-11-114-032-00000 16-11-114-032-00000 16-11-114-032-00000 17-18-103-003-000000 17-18-103-003-0000000000000000000000000000 | 2011 W WASHINGTON BLVD 506 N MONTICELLO AVE 637 N TRUMBULL AVE 411 N RIDGEWAY AVE 416 N LAWNDALE AVE 428 N TROY ST 549 N LAWNDALE AVE 3738 W HURON ST 726 N HAMILIN AVE 738 N ST LOUIS AVE 3501 W CHICAGO AVE 619 N TOUIS AVE 619 N TROY ST 628 N RIDGEWAY AVE 525 N ALBANY AVE 2293 W FULTON ST 1220 N NORTH BRANCH ST 2059 W MADISON ST 2054 W WARREN BLVD 2126 W MADISON ST 2945 W JACKSON BLVD 2929 W MADISON ST 2945 W JACKSON BLVD 2929 W MADISON ST 2925 W MADISON ST 2933 W MADISON ST 2855 W LAKE ST 2432 W MADISON ST 2855 W LAKE ST 2432 W MADISON ST 330 S FRANCISCO AVE 2649 W WILCOX ST 3130 S FRANCISCO AVE 2649 W WILCOX ST 3126 W LAKE ST 2937 W FIFTH AVE | Owned by City | RT-4 RT-4 RT-4 RT-4 RT-4 RT-4 RT-4 RT-4 | 27 NEAR WEST SIDE 27 HUMBOLDT PARK 27 HOMBOLDT PARK 27 NEAR WEST SIDE 27 NEAR WEST SIDE 27 NEAR WEST SIDE 27 HUMBOLDT PARK 27 EAST GARFIELD PARK 27 NEAR WEST SIDE 27 NEAR WEST SIDE 27 NEAR WEST SIDE 27 NEAR WEST SIDE 27 EAST GARFIELD PARK 27 EAST GARFIELD PARK 27 NEAR WEST SIDE 27 NEAR WEST SIDE 27 EAST GARFIELD PARK 27 EAST GARFIELD | Partially Verified Verified Unverified | 9/1/1977 |
| 17-07-327-014-0000 16-11-124-043-0000 16-11-124-007-0000 16-11-131-022-0000 16-11-131-023-0000 16-11-131-023-0000 16-11-104-029-0000 16-11-104-029-0000 16-11-104-029-0000 16-11-104-029-0000 16-11-101-024-0000 16-11-101-009-0000 16-11-101-009-0000 16-11-101-009-0000 16-11-101-009-0000 16-11-101-009-0000 16-11-101-009-0000 16-11-101-009-0000 16-11-101-009-0000 17-18-101-009-0000 17-18-101-009-0000 17-18-101-009-0000 17-18-101-009-0000 18-13-111-003-00000 16-13-111-003-00000 16-13-111-003-00000 16-13-103-009-00000 16-13-103-009-00000 16-13-103-009-00000 16-13-103-009-00000 16-13-103-009-00000 16-13-103-009-00000 16-13-103-009-00000 16-13-103-009-00000 16-13-103-009-00000 16-13-103-009-00000 16-13-103-009-00000 16-13-103-009-00000 16-13-103-009-00000 16-13-202-009-00000 16-13-202-009-00000 16-13-302-009-00000 16-13-312-01-00000 16-13-312-01-00000 16-13-312-01-00000 16-13-312-01-00000 16-13-312-01-00000 16-13-312-01-00000 16-13-312-01-00000 16-13-312-01-00000 16-13-308-009-00000 16-13-308-009-00000 16-13-308-009-00000 16-13-308-009-00000 16-13-308-009-00000 16-13-308-009-00000 16-13-308-009-00000 16-13-308-009-00000 16-13-308-009-00000 16-13-308-009-00000 16-13-308-009-00000 16-13-308-009-00000 16-13-308-009-00000 16-13-308-009-00000 16-13-308-009-00000 16-13-308-000000 | 2011 W WASHINGTON BLVD 506 M MONTICELLO AVE 637 N TRUMBULL AVE 411 N RIDGEWAY AVE 416 N LAWNDALE AVE 428 N TROY ST 549 N LAWNDALE AVE 3738 W HURON ST 726 N HAMLIN AVE 738 N ST LOUIS AVE 600 N CENTRAL PARK AVE 615 N KEDZIE AVE 619 N TROY ST 628 N RIDGEWAY AVE 525 N ALBANY AVE 525 N ALBANY AVE 525 N ALBANY AVE 526 W MADISON ST 1220 N NORTH BRANCH ST 12054 W WARREN BLVD 2126 W MADISON ST 954 N HAMLIN AVE 939 N DRAKE AVE 2842 W ADAMS ST 2927 W MADISON ST 2927 W MADISON ST 2927 W MADISON ST 2925 W MADISON ST 2925 W MADISON ST 2543 W WARREN BLVD 127 S SACRAMENTO BLVD 1494 W MONROE ST 2553 W MADISON ST 2533 S FRANCISCO AVE 2649 W WILCOX ST 3126 W LAKE ST 2937 W FIFTH AVE 3112 W WALNUT ST | Owned by City - | RT-4 RT-4 RT-4 RS-3 RT-4 RS-3 RT-4 RT-4 RS-3 RT-4 C1-1 RS-3 RT-4 PMD 3 B1-3 RT-4 PMD 3 RT-4 PMD 3 RT-4 PMD 3 RT-4 PMD 3 RT-4 RT-4 PMD 3 RT-4 RT-4 PMD 3 RT-4 RT-4 RT-4 RT-4 RT-4 RT-4 RT-4 RT-4 | 27 NEAR WEST SIDE 27 HUMBOLDT PARK 27 NEAR WEST SIDE 27 NEAR WEST SIDE 27 NEAR WEST SIDE 27 NEAR WEST SIDE 27 HUMBOLDT PARK 27 EAST GARFIELD PARK 27 NEAR WEST SIDE 28 TEAST GARFIELD PARK 29 LEAST GARFIELD PARK 27 EAST GARFIELD PARK 28 EAST GARFIELD PARK 29 E | Partially Verified Verified Unverified | 9/1/1977 |
| 17-07-327-014-0000 16-11-124-043-0000 16-11-124-043-0000 16-11-131-022-0000 16-11-131-022-0000 16-11-131-023-0000 16-11-104-029-0000 16-11-104-029-0000 16-11-104-029-0000 16-11-104-029-0000 16-11-104-019-0000 16-11-101-001-0000 16-11-101-001-0000 16-11-101-001-0000 16-11-103-019-0000 16-11-103-019-0000 16-11-103-019-0000 16-11-114-032-0000 16-11-103-019-0000 17-18-103-023-0000 17-18-103-023-0000 17-18-103-019-0000 16-13-110-0000 16-13-110-0000 16-13-110-0000 16-13-110-0000 16-13-110-0000 16-13-110-0000 16-13-110-0000 16-13-103-009-0000 16-13-103-009-0000 16-13-103-009-0000 16-13-103-009-0000 16-13-103-009-0000 16-13-103-009-0000 16-13-103-009-0000 16-13-103-009-0000 16-13-103-009-0000 16-13-103-009-0000 16-13-103-009-0000 16-13-103-009-0000 16-13-103-009-0000 16-13-103-009-0000 16-13-103-009-0000 16-13-103-009-0000 16-13-103-009-0000 16-13-108-013-0000 16-13-108-013-0000 16-13-108-013-0000 16-11-212-013-0000 | 2011 W WASHINGTON BLVD 506 N MONTICELLO AVE 637 N TRUMBULL AVE 411 N RIDGEWAY AVE 416 N LAWNDALE AVE 428 N TROY ST 549 N LAWNDALE AVE 738 N HURON ST 726 N HAMLIN AVE 738 N ST LOUIS AVE 615 N KEDZIE AVE 615 N KEDZIE AVE 619 N TROY ST 628 N RIDGEWAY AVE 525 N ALBANY AVE 2243 W FULTON ST 1220 N NORTH BRANCH ST 1209 W MADISON ST 12054 W WARREN BLVD 2126 W MADISON ST 954 N HAMLIN AVE 2842 W ADAMS ST 2952 W MADISON ST 2929 W MADISON ST 2929 W MADISON ST 2929 W MADISON ST 2929 W MADISON ST 2921 W MADISON ST 2925 W JACKSON BLVD 2929 W MADISON ST 2925 W MADISON ST 2933 W MAREN BLVD 127 S SACRAMENTO ST 2835 W LAKE ST 2837 W MADISON ST 330 S FRANCISCO AVE 2649 W WILCOX ST 3126 W LAKE ST 2937 W FIFTH AVE 3112 W WALNUT ST 626 N CHRISTIANA AVE | Owned by City | RT-4 RT-4 RT-4 RT-4 RS-3 RT-4 RT-4 RS-3 RT-4 RT-4 RS-3 RT-4 RT-4 RS-3 RT-4 RS-3 RT-4 RT-3 RT-4 RT-3 RT-4 RT-2 C1-2 C1-2 C1-2 C1-2 C1-2 C1-2 C1-2 M1-2 C1-2 M1-3 RT-4 RT-4 RT-4 RT-4 RT-4 RT-4 RT-4 RT-4 | 27 NEAR WEST SIDE 27 HUMBOLDT PARK 27 HOMBOLDT PARK 27 NEAR WEST SIDE 27 NEAR WEST SIDE 27 NEAR WEST SIDE 27 HUMBOLDT PARK 27 EAST GARFIELD PARK 27 EAST GARFIE | Partially Verified Verified Unverified | 9/1/1977 |
| 17-07-327-014-0000 16-11-124-043-0000 16-11-124-043-0000 16-11-131-022-0000 16-11-131-022-0000 16-11-131-043-0000 16-11-104-029-0000 16-11-104-029-0000 16-11-104-029-0000 16-11-201-024-0000 16-11-201-024-0000 16-11-201-024-0000 16-11-201-024-0000 16-11-104-019-0000 16-11-104-019-0000 16-11-104-019-0000 16-11-104-019-0000 16-11-104-019-0000 16-11-104-019-0000 16-11-104-019-0000 16-11-104-019-0000 17-18-103-009-0000 17-18-103-009-0000 16-13-103-009-0000 16-13-103-009-0000 16-13-103-009-0000 16-13-103-009-0000 16-13-103-009-0000 16-13-103-009-0000 16-13-103-009-0000 16-13-103-009-0000 16-13-103-009-0000 16-13-103-009-0000 16-13-103-009-0000 16-13-103-009-0000 16-13-103-009-0000 16-13-103-009-0000 16-13-103-009-0000 16-13-103-109-0000 16-13-103-109-0000 16-13-103-109-0000 16-13-103-109-0000 16-13-103-109-0000 16-13-103-109-0000 16-13-108-109-0000 16-13-108-013-0000 16-13-108-013-0000 16-13-108-013-0000 16-13-108-013-0000 16-13-108-013-0000 16-13-108-013-0000 16-11-227-007-0000 | 2011 W WASHINGTON BLVD 506 N MONTICELLO AVE 637 N TRUMBULL AVE 411 N RIDGEWAY AVE 416 N LAWNDALE AVE 428 N TROY ST 549 N LAWNDALE AVE 738 W HURON ST 726 N HAMLIN AVE 738 N ST LOUIS AVE 615 N KEDZIE AVE 615 N KEDZIE AVE 619 N TROY ST 628 N RIDGEWAY AVE 525 N ALBANY AVE 525 N ALBANY AVE 526 N ALBANY AVE 527 N W FULTON ST 1220 N NORTH BRANCH ST 1020 N W MADISON ST 1024 W WARREN BLVD 2126 W MADISON ST 924 W MADISON ST 925 W JACKSON BLVD 229 W MADISON ST 2925 W MADISON ST 2933 W MADISON ST 2933 W MADISON ST 2533 W MADISON ST 2535 W LAKE ST 2337 W FIFTH AVE 3112 W WALNUT ST 626 N CHRISTIANA AVE 3409 W FRANKLIN BLVD 2056 W WARDISON ST | Owned by City | RT-4 RT-4 RT-4 RT-4 RT-4 RT-4 RS-3 RT-4 RT-4 RS-3 RT-4 RT-4 RS-3 RT-4 RS-3 RT-4 RS-3 RT-4 RS-3 RT-4 RT-2 C1-2 C1-2 C1-2 C1-2 C1-2 C1-2 M1-2 C1-2 M1-3 RT-4 RT-4 RT-4 RT-4 RT-4 RT-4 RT-4 RT-4 | 27 NEAR WEST SIDE 27 HUMBOLDT PARK 27 HOMBOLDT PARK 27 EAST GARFIELD PARK 27 HUMBOLDT PARK 27 EAST GARFIELD PARK 27 HUMBOLDT PARK 27 HUMB | Partially Verified Verified Unverified | 9/1/1977 |
| 17-07-327-014-0000 16-11-124-043-0000 16-11-124-043-0000 16-11-131-022-0000 16-11-131-022-0000 16-11-131-043-0000 16-11-104-029-0000 16-11-104-029-0000 16-11-104-029-0000 16-11-201-024-0000 16-11-201-024-0000 16-11-201-024-0000 16-11-201-024-0000 16-11-104-012-0000 16-11-104-012-0000 16-11-104-012-0000 16-11-104-012-0000 16-11-104-012-0000 16-11-104-012-0000 16-11-104-012-0000 16-11-104-012-0000 16-11-104-012-0000 16-11-104-012-0000 16-11-104-012-0000 16-11-104-012-0000 16-11-104-012-0000 16-11-104-012-0000 16-11-104-012-0000 16-11-104-012-0000 16-11-104-012-0000 16-11-104-012-0000 16-11-104-012-0000 16-11-104-012-0000 16-11-104-012-0000 16-11-104-012-0000 16-11-104-012-0000 16-11-104-012-0000 16-11-104-012-0000 16-11-104-010-0000 16-11-104-010-0000 16-11-104-010-0000 16-11-104-010-0000 16-11-104-010-0000 16-11-104-010-0000 16-11-104-010-0000 16-11-104-010-0000 16-11-104-010-0000 16-11-104-010-0000 16-11-104-010-0000 16-11-104-010-0000 16-11-104-010-0000 16-11-104-010-0000 16-11-104-010-0000 16-11-104-010-0000 16-11-104-010-0000 16-11-104-010-0000 16-11-104-010-0000 16-11-104-010-0000 16-11-104-010-0000 16-11-104-010-0000 16-11-104-010-0000 | 2011 W WASHINGTON BLVD 506 N MONTICELLO AVE 637 N TRUMBULL AVE 411 N RIDGEWAY AVE 416 N LAWNIDALE AVE 428 N TROY ST 549 N LAWNIDALE AVE 3738 W HURON ST 726 N HAMILIN AVE 3738 W HURON ST 726 N HAMILIN AVE 3738 W HURON ST 726 N HAMILIN AVE 738 N ST LOUIS AVE 619 N TOUIS AVE 619 N TROY ST 628 N RIDGEWAY AVE 629 N KEDZIE AVE 619 N TROY ST 1220 N NORTH BRANCH ST 1220 N NORTH BRANCH ST 1220 N WADISON ST 1220 N WADISON ST 1245 W WARREN BLVD 1216 W MADISON ST 1295 W JACKSON BLVD 1292 W MADISON ST 1295 W JACKSON BLVD 1292 W MADISON ST 12925 W MADISON ST 1293 N WARREN BLVD 127 S SACRAMENTO BLVD 1449 W MONROE ST 12553 W MADISON ST 12555 W MADISON ST 12555 W MADISON ST 12553 W MADISON ST 12533 W MADISON ST 12533 W MADISON ST 12553 W MADISON ST 12553 W MADISON ST 1263 N CHRISTIAN AVE 1312 W WALNUT ST 126 N CHRISTIANA AVE 1312 W WARREN BLVD 1312 W WARREN BLVD 1312 W WARREN BLVD 1315 W WARREN BLVD 1316 W WARREN BLVD 1317 W WALNUT ST 1318 WARREN BLVD 1319 W WARREN BLVD 1310 W WARREN BLVD | Owned by City - | RT-4 RT-4 RT-4 RT-4 RT-4 RT-4 RT-4 RT-3 RT-4 RT-4 RT-3 RT-4 RT-4 RS-3 RT-4 RS-3 RT-4 RS-3 RT-4 RS-3 RT-4 RT-2 C1-2 C1-2 RT-4 PD 103 C1-2 RT-4 PD 103 C1-2 RT-4 RT-4 RT-4 RT-4 RT-4 RT-4 RT-4 RT-4 | 27 NEAR WEST SIDE 27 HUMBOLDT PARK 27 HOMBOLDT PARK 27 HOMBOLDT PARK 27 EAST GARFIELD PARK 27 EAST GARFIELD PARK 28 HUMBOLDT PARK 27 EAST GARFIELD PARK 28 FAST GARFIELD PARK 27 EAST GARFIELD PARK 28 FAST GARFIELD PARK 29 EAST GARFIELD PARK 20 EAST GARFIELD PARK 21 EAST GARFIELD PARK 27 EAST GARFIELD PARK 27 EAST GARFIELD PARK 28 FAST GARFIELD PARK 29 EAST GARFIELD PARK 21 EAST GARFIELD PARK 27 HUMBOLDT PARK 28 HUMBOLDT PARK 29 HUMBOLDT PARK 27 HUMBO | Partially Verified Verified Unverified | 9/1/1977 |
| 17-07-327-014-0000 16-11-124-043-0000 16-11-121-007-0000 16-11-131-022-0000 16-11-131-022-0000 16-11-131-023-0000 16-11-104-029-0000 16-11-104-029-0000 16-11-104-029-0000 16-11-104-029-0000 16-11-104-009-0000 16-11-104-009-0000 16-11-104-009-0000 16-11-102-012-00000 16-11-108-019-00000 16-11-108-019-00000 16-11-108-019-00000 16-11-108-019-00000 17-18-103-023-00000 17-18-103-023-00000 17-18-103-023-00000 18-13-110-00000 16-13-110-000000 16-13-111-023-00000 16-13-110-000000000000000000000000000000 | 2011 W WASHINGTON BLVD 506 M MONTICELLO AVE 637 N TRUMBULL AVE 411 N RIDGEWAY AVE 416 N LAWNDALE AVE 428 N TROY ST 549 N LAWNDALE AVE 3738 W HURON ST 726 N HAMLIN AVE 3738 W HURON ST 726 N HAMLIN AVE 738 N ST LOUIS AVE 615 N KEDZIE AVE 615 N KEDZIE AVE 619 N TROY ST 628 N RIDGEWAY AVE 525 N ALBANY AVE 525 N ALBANY AVE 525 N ALBANY AVE 526 N WADISON ST 1220 N NORTH BRANCH ST 1220 N WARREN BLVD 1216 W MADISON ST 939 N DRAKE AVE 2842 W ADAMS ST 2945 W JACKSON BLVD 2929 W MADISON ST 2927 W MADISON ST 2927 W MADISON ST 2927 W MADISON ST 2928 W MADISON ST 2928 W MADISON ST 2928 W MADISON ST 2929 W MADISON ST 2929 W MADISON ST 2929 W MADISON ST 2921 W MADISON ST 2925 W MADISON ST 2933 W MADISON ST 2543 W WARREN BLVD 127 S SACRAMENTO BLVD 149 W MONROE ST 2553 W MADISON ST 2533 W MADISON ST 2533 W MADISON ST 2533 W MADISON ST 2533 W MADISON ST 2539 W MAREN BLVD 127 S ACRAMENTO BLVD 149 W MONROE ST 2555 W MADISON ST 2531 W MADISON ST 2532 W MADISON ST 2533 W MADISON ST 2534 W WARREN BLVD 127 S ACRAMENTO BLVD 149 W WORKEN BLVD 150 W WARREN BLVD 150 W | Owned by City - | RT-4 RT-4 RT-4 RT-4 RS-3 RT-4 RT-2 RT-4 RT-3 RT-4 RT-3 RT-4 RT-3 RT-4 RT-4 RT-4 RT-4 RT-4 RT-4 RT-4 RT-4 | 27 NEAR WEST SIDE 27 HUMBOLDT PARK 27 NEAR WEST SIDE 27 NEAR WEST SIDE 27 NEAR WEST SIDE 27 NEAR WEST SIDE 28 TAST GARFIELD PARK 27 EAST GARFIELD PARK 27 EAST GARFIELD PARK 27 EAST GARFIELD PARK 28 TEAST GARFIELD PARK 29 EAST GARFIELD PARK 20 TEAST GARFIELD PARK 21 EAST GARFIELD PARK 27 EAST GARFIELD PARK 27 EAST GARFIELD PARK 27 EAST GARFIELD PARK 27 NEAR WEST SIDE 27 NEAR WEST SIDE 27 NEAR WEST SIDE 27 EAST GARFIELD PARK 27 HUMBOLDT PARK 27 HUMBOL | Partially Verified Verified Unverified | 9/1/1977 |
| 17-07-327-014-0000 16-11-124-043-0000 16-11-124-043-0000 16-11-131-022-0000 16-11-131-022-0000 16-11-131-023-0000 16-11-104-029-0000 16-11-104-029-0000 16-11-104-029-0000 16-11-201-009-0000 16-11-201-009-0000 16-11-103-019-0000 16-11-103-019-0000 16-11-103-019-0000 16-11-103-019-0000 16-11-103-019-0000 16-11-103-019-0000 16-11-103-019-0000 16-11-103-019-0000 16-11-103-019-0000 16-11-103-019-0000 17-18-103-0000 17-18-103-0000 16-13-103-0000 16-13-103-0000 16-13-103-0000 16-13-103-00000 16-13-103-00000 16-13-103-00000 16-13-103-00000 16-13-103-00000 16-13-103-00000 16-13-103-00000 16-13-103-00000 16-13-103-000000 16-13-103-000000 16-13-103-000000 16-13-103-0000000 16-13-103-000000000000000000000000000000 | 2011 W WASHINGTON BLVD 506 N MONTICELLO AVE 637 N TRUMBULL AVE 411 N RIDGEWAY AVE 416 N LAWNDALE AVE 428 N TROY ST 549 N LAWNDALE AVE 3738 W HURON ST 726 N HAMILIN AVE 3381 NST LOUIS AVE 615 N KEDZIE AVE 615 N KEDZIE AVE 619 N TROY ST 628 N RIDGEWAY AVE 525 N ALBANY AVE 525 N ALBANY AVE 526 N WADISON ST 1020 N WADISON ST 1021 W WARREN BLVD 1216 W MADISON ST 1024 W WARREN BLVD 1216 W MADISON ST 1025 W JACKSON BLVD 1029 W MADISON ST 1029 W MADISON ST 1025 W MADISON ST 1025 W JACKSON BLVD 1029 W MADISON ST 1029 W MADISON ST 1029 W MADISON ST 1029 W MADISON ST 1025 W JACKSON BLVD 1029 W MADISON ST 1025 W MADISON ST 1033 W MAREN BLVD 1149 W MONROE ST 1055 W MADISON ST 1056 W LAKE ST 1057 W HARMILIN AVE 1056 W WARREN BLVD 1057 W HAMILIN AVE 1057 W HAMILIN AVE | Owned by City | RT-4 RT-4 RT-4 RT-4 RT-4 RT-4 RS-3 RT-4 RT-4 RS-3 RT-4 RT-4 RS-3 RT-4 RS-3 RT-4 RS-3 RT-4 RS-3 RT-4 RT-4 RS-3 RT-4 RT-2 C1-2 C1-2 C1-2 C1-2 C1-2 M1-2 C1-2 M1-2 C1-2 M1-2 RT-4 RT-4 RT-4 RT-4 RT-4 RT-4 RT-1 RT-4 RT-1 RT-1 RS-3 RT-4 RT-4 RT-4 RT-1 RT-1 RT-1 RT-1 RT-1 RT-1 RT-1 RT-1 | 27 NEAR WEST SIDE 27 HUMBOLDT PARK 27 HOMBOLDT PARK 27 PARA WEST SIDE 27 NEAR WEST SIDE 27 NEAR WEST SIDE 27 NEAR WEST SIDE 27 HUMBOLDT PARK 27 EAST GARFIELD PARK 27 NEAR WEST SIDE 27 EAST GARFIELD PARK 27 NEAR WEST SIDE 27 EAST GARFIELD PARK 27 HUMBOLDT PARK 27 | Partially Verified Verified Unverified | 9/1/1977 |
| 17-07-327-014-0000 16-11-124-043-0000 16-11-124-007-0000 16-11-131-042-0000 16-11-131-043-0000 16-11-131-043-0000 16-11-104-029-0000 16-11-104-029-0000 16-11-104-029-0000 16-11-104-029-0000 16-11-104-009-0000 16-11-104-009-0000 16-11-104-009-0000 16-11-104-009-0000 16-11-104-009-0000 16-11-104-009-0000 16-11-104-009-0000 16-11-104-009-0000 17-18-103-009-0000 17-18-103-009-0000 17-18-103-009-0000 17-18-103-009-0000 18-13-111-003-00000 16-13-111-003-00000 16-13-111-003-00000 16-13-111-003-00000 16-13-111-003-00000 16-13-103-009-00000 16-13-103-009-00000 16-13-103-009-00000 16-13-103-009-00000 16-13-103-009-00000 16-13-103-009-00000 16-13-103-009-00000 16-13-103-009-00000 16-13-103-009-00000 16-13-103-009-00000 16-13-103-009-00000 16-13-103-009-00000 16-13-103-009-00000 16-13-103-009-00000 16-11-11-103-000000000000000000000000000 | 2011 W WASHINGTON BLVD 506 M MONTICELLO AVE 637 N TRUMBULL AVE 411 N RIDGEWAY AVE 416 N LAWNDALE AVE 428 N TROY ST 549 N LAWNDALE AVE 738 N HAWNDALE AVE 738 N HAWNDALE AVE 738 N ST LOUIS AVE 600 N CENTRAL PARK AVE 615 N KEDZIE AVE 619 N TROY ST 628 N RIDGEWAY AVE 525 N ALBANY AVE 525 N ALBANY AVE 526 N ALBANY AVE 526 N WADISON ST 1220 N NORTH BRANCH ST 2059 W MADISON ST 2054 W WARREN BLVD 2126 W MADISON ST 2937 W HADISON ST 2937 W MADISON ST 2927 W MADISON ST 2927 W MADISON ST 2927 W MADISON ST 2938 W WARREN BLVD 127 S SACRAMENTO BLVD 1479 W MADISON ST 2932 W WARREN BLVD 2127 S SACRAMENTO BLVD 1479 W MADISON ST 2533 W MADISON ST 2544 W WILLOX ST 3116 W LAKE ST 2417 W WALNUT ST 626 N CHRISTIANA AVE 3400 W FRANKLIN BLVD 2056 W WARREN BLVD 2056 W MADISON ST 2011 N EEDZIE AVE 2137 W LAKE ST 237 N HAMLIN AVE 646 N RIDGEWAY AVE | Owned by City - | RT-4 RT-4 RT-4 RT-4 RT-4 RS-3 RT-4 RT-4 RS-3 RT-4 RT-4 RS-3 RT-4 RT-2 RT-4 RT-1 RT-4 RT-1 RT-1 RT-1 RT-1 RT-1 RT-1 RT-1 RT-1 | 27 NEAR WEST SIDE 27 HUMBOLDT PARK 27 HAST SIDE 27 NEAR WEST SIDE 27 NEAR WEST SIDE 27 NEAR WEST SIDE 27 NEAR WEST SIDE 27 HUMBOLDT PARK 27 EAST GARFIELD PARK 27 EAST GARFIELD PARK 27 EAST GARFIELD PARK 28 FAST GARFIELD PARK 29 EAST GARFIELD PARK 20 EAST GARFIELD PARK 21 EAST GARFIELD PARK 27 EAST GARFIELD PARK 27 EAST GARFIELD PARK 28 FAST GARFIELD PARK 29 EAST GARFIELD PARK 21 EAST GARFIELD PARK 27 NEAR WEST SIDE 27 NEAR WEST SIDE 28 NEAR WEST SIDE 29 NEAR WEST SIDE 27 NEAR WEST SIDE 27 EAST GARFIELD PARK 27 HUMBOLDT PARK 27 H | Partially Verified Verified Unverified | 9/1/1977 |
| 17-07-327-014-0000 16-11-124-043-0000 16-11-121-007-0000 16-11-131-022-0000 16-11-131-022-0000 16-11-131-03-0000 16-11-104-029-0000 16-11-104-029-0000 16-11-104-029-0000 16-11-101-028-0000 16-11-101-009-0000 16-11-101-009-0000 16-11-117-041-0000 16-12-102-012-0000 16-12-102-012-0000 16-12-108-012-0000 16-12-108-012-0000 16-12-108-012-0000 16-12-108-012-0000 16-12-108-012-0000 17-18-103-023-0000 17-18-103-023-0000 17-18-103-013-0000 16-13-111-023-0000 16-13-111-023-0000 16-13-111-023-0000 16-13-110-0000 16-13-110-0000 16-13-110-0000 16-13-103-010-0000 16-13-103-010-0000 16-13-103-010-0000 16-13-103-010-0000 16-13-103-010-0000 16-13-103-010-0000 16-13-103-010-0000 16-13-103-010-0000 16-13-103-010-0000 16-13-103-010-0000 16-13-103-010-0000 16-13-103-010-0000 16-13-103-010-0000 16-13-103-010-0000 16-13-103-010-0000 16-13-103-010-0000 16-13-103-010-0000 16-11-111-010-00000 16-11-111-010-00000 16-11-111-010-00000 16-11-111-010-00000 16-11-111-010-00000 16-11-111-010-00000 16-11-111-010-00000 16-11-111-010-00000 16-11-111-010-00000 16-11-111-010-00000 16-11-111-010-00000 16-11-111-010-00000 16-11-111-010-00000 16-11-111-010-00000 16-11-111-010-00000 16-11-111-010-00000 16-11-111-010-00000 16-11-111-010-00000 16-11-111-010-00000 16-11-111-010-00000 16-11-111-010-00000 16-11-111-010-00000 16-11-111-010-00000 16-11-111-010-00000 16-11-111-010-00000 16-11-111-010-00000 16-11-111-010-00000 16-11-111-010-00000 | 2011 W WASHINGTON BLVD 506 M MONTICELLO AVE 637 N TRUMBULL AVE 411 N RIDGEWAY AVE 416 N LAWNDALE AVE 428 N TROY ST 549 N LAWNDALE AVE 3738 W HURON ST 726 N HAMLIN AVE 738 N ST LOUIS AVE 615 N KEDZIE AVE 615 N KEDZIE AVE 619 N TROY ST 628 N RIDGEWAY AVE 525 N ALBANY AVE 525 N ALBANY AVE 526 N ALBANY AVE 527 N WADISON ST 1020 N WADISON ST 1021 W MADISON ST 1024 W WARREN BLVD 1126 W MADISON ST 1024 W WARREN BLVD 1127 S ACCRAMENTO BLVD 1127 S ACCRAMENTO BLVD 1128 W MONOE ST 1025 W WADISON ST 1025 W WADISON ST 1027 W MADISON ST 1027 S ACCRAMENTO BLVD 1449 W MONROE ST 1025 W MADISON ST 1027 W HADISON ST 1028 W HADISON ST 1029 W WARREN BLVD 1056 W WARREN BL | Owned by City - | RT-4 RT-4 RT-4 RT-4 RT-4 RT-4 RS-3 RT-4 RT-4 RS-3 B3-1 RT-4 RS-3 RT-4 RS-3 RT-4 RS-3 RT-4 RT-3 RT-4 RT-3 RT-4 RT-3 RT-4 RT-3 RT-4 RT-4 RT-4 RT-4 RT-4 RT-4 RT-4 RT-4 | 27 NEAR WEST SIDE 27 HUMBOLDT PARK 27 NEAR WEST SIDE 27 NEAR WEST SIDE 27 NEAR WEST SIDE 27 HUMBOLDT PARK 27 EAST GARFIELD PARK 27 EAST GARFIELD PARK 28 FAST GARFIELD PARK 27 EAST GARFIELD PARK 28 FAST GARFIELD PARK 29 EAST GARFIELD PARK 21 EAST GARFIELD PARK 27 NEAR WEST SIDE 27 EAST GARFIELD PARK 27 NEAR WEST SIDE 27 EAST GARFIELD PARK 27 HUMBOLDT PARK 27 HUMBO | Partially Verified Verified Unverified Unverified Unverified Unverified Unverified Verified Unverified | 9/1/1977 |
| 17-07-327-014-0000 16-11-124-043-0000 16-11-124-007-0000 16-11-131-042-0000 16-11-131-043-0000 16-11-131-043-0000 16-11-104-029-0000 16-11-104-029-0000 16-11-104-029-0000 16-11-104-029-0000 16-11-104-009-0000 16-11-104-009-0000 16-11-104-009-0000 16-11-104-009-0000 16-11-104-009-0000 16-11-104-009-0000 16-11-104-009-0000 16-11-104-009-0000 17-18-103-009-0000 17-18-103-009-0000 17-18-103-009-0000 17-18-103-009-0000 18-13-111-003-00000 16-13-111-003-00000 16-13-111-003-00000 16-13-111-003-00000 16-13-111-003-00000 16-13-103-009-00000 16-13-103-009-00000 16-13-103-009-00000 16-13-103-009-00000 16-13-103-009-00000 16-13-103-009-00000 16-13-103-009-00000 16-13-103-009-00000 16-13-103-009-00000 16-13-103-009-00000 16-13-103-009-00000 16-13-103-009-00000 16-13-103-009-00000 16-13-103-009-00000 16-11-11-103-000000000000000000000000000 | 2011 W WASHINGTON BLVD 506 M MONTICELLO AVE 637 N TRUMBULL AVE 411 N RIDGEWAY AVE 416 N LAWNDALE AVE 428 N TROY ST 549 N LAWNDALE AVE 738 N HAWNDALE AVE 738 N HAWNDALE AVE 738 N ST LOUIS AVE 600 N CENTRAL PARK AVE 615 N KEDZIE AVE 619 N TROY ST 628 N RIDGEWAY AVE 525 N ALBANY AVE 525 N ALBANY AVE 526 N ALBANY AVE 526 N WADISON ST 1220 N NORTH BRANCH ST 2059 W MADISON ST 2054 W WARREN BLVD 2126 W MADISON ST 2937 W HADISON ST 2937 W MADISON ST 2927 W MADISON ST 2927 W MADISON ST 2927 W MADISON ST 2938 W WARREN BLVD 127 S SACRAMENTO BLVD 1479 W MADISON ST 2932 W WARREN BLVD 2127 S SACRAMENTO BLVD 1479 W MADISON ST 2533 W MADISON ST 2544 W WILLOX ST 3116 W LAKE ST 2417 W WALNUT ST 626 N CHRISTIANA AVE 3400 W FRANKLIN BLVD 2056 W WARREN BLVD 2056 W MADISON ST 2011 N EEDZIE AVE 2137 W LAKE ST 237 N HAMLIN AVE 646 N RIDGEWAY AVE | Owned by City - | RT-4 RT-4 RT-4 RT-4 RT-4 RS-3 RT-4 RT-4 RS-3 RT-4 RT-4 RS-3 RT-4 RT-2 RT-4 RT-1 RT-4 RT-1 RT-1 RT-1 RT-1 RT-1 RT-1 RT-1 RT-1 | 27 NEAR WEST SIDE 27 HUMBOLDT PARK 27 HAST SIDE 27 NEAR WEST SIDE 27 NEAR WEST SIDE 27 NEAR WEST SIDE 27 NEAR WEST SIDE 27 HUMBOLDT PARK 27 EAST GARFIELD PARK 27 EAST GARFIELD PARK 27 EAST GARFIELD PARK 28 FAST GARFIELD PARK 29 EAST GARFIELD PARK 20 EAST GARFIELD PARK 21 EAST GARFIELD PARK 27 EAST GARFIELD PARK 27 EAST GARFIELD PARK 28 FAST GARFIELD PARK 29 EAST GARFIELD PARK 21 EAST GARFIELD PARK 27 NEAR WEST SIDE 27 NEAR WEST SIDE 28 NEAR WEST SIDE 29 NEAR WEST SIDE 27 NEAR WEST SIDE 27 EAST GARFIELD PARK 27 HUMBOLDT PARK 27 H | Partially Verified Verified Unverified | 9/1/1977 |

| 16-11-116-021-0000 16-11-113-021-0000 | | | | | | |
|-------------------------------------------------------------------------------------------------------------------------------------------------------------------------------------------------------------------------------------------------------------------------------------------------------------------------------------------------------------------------------------------------------------------------------------------------------------------------------------------------------------------------------------------------------------------------------------------------------------------------------------------------------------------------------------------------------------------------------------------------------------------------------------------------------------------------------------------------------------------------------------------------------------------------------------------------------------------------------------------------------------------------------------------------------|-------------------------------------------------------------------------------------------------------------------------------------------------------------------------------------------------------------------------------------------------------------------------------------------------------------------------------------------------------------------------------------------------------------------------------------------------------------------------------------------------------------------------------------------------------------------------------------------------------------------------------------------------------------------------------------------------------------------------------------------------------------------------------------------------------------------------------------|-------------------------------------------------------------------------------------------------------------------------------------------------------------------------------------------------------------------------------------------------------------------------------------------------------------------------------------------------------------------------------------------------------------------------------------------------------------------------------------------------------------------------------------------------------------------------------------------------------------------------------------------------------------------------------------------------------------------------------------------------------------------------------------------------------------------------------------------------------------------------------------------------------------------------------------------------------------|------------------------------------------------------------------------------------------------------------------------------------------------------------------------------------------------------------------------------------------------------------------------------------------------------------------------------------------------------------------------------------------------------------------------------------------------------------------------------------------------------------------------------------------------------------------------------------------------------------------------------------------------------------------------------------------------------------------------------------------------------------------------------------------------------------------------------------|--------------------------------------------------------------------------------------------------------------------------------------------------------------------------------------------------------------------------------------------------------------------------------------------------------------------------------------------------------------------------------------------------------------------------------------------------------------------------------------------------------------------------------------------------------------------------------------------------------------------------------------------------------------------------------------------------------------------------------------------------------------------------------------------------------------------------------------------------------------------------------------------------------------------------------------------------------------------------------------------------------------------------------------------------------------------------------------------------------------------------------------------------------------------------------------------------------------------------------------------------------------------------------------------------------------------------------------------------------------------------------------------------------------------------------------------------------------------------------------------------------------------------------------------------------------------------------------------------------------------------------------------------------------------------------------------------------------------------------------------------------------------------------------------------------------------------------------------------------------------------------------------------------------------------------------------------------------------------------------------------------------------------------------------------------------------------------------------------------------------------------|----------------------------------------------------------------------------------------------------------------------------------------------------------------------------------------------------------------------------------------------------------------------------------------------------------------------------------------------------------------------------------------------------------------------------------------------------------------------------------------------------------------------------------------------------------------------------------------------------------------------------------------------------------------------------------------------------------------------------------------------------------------------------------------------------------------------------------------------------------------------------------------------------------------------------------------------------------------------------------------------------------------------------------------------------------------------------------------------------------------------------------------------------------------------------------------------------------------------------------------------------------------------------------------------------------------------------------------------------------------------------------------------------------------------------------------------------------------------------------------------------------------------------------------------------------------------------------------------------------------------------------------------------------------------------------------------------------------------------------------------------------------------------------------------------------------------------------------------------------------------------------------------------------------------------------------------------------------------------------------------------------------------------------------------------------------------------------------------------------------------------------------------------------------------------------------------------------------------------------------------------------------------------------------------------------------------------------------------------------------------------------------------------------------------------------------------------------------------------------|-------------------------------------------------------------------------------------------------------------------------------------------------------------------------------------------------------------------------------------------------------------------------------------------------------------------------------------------------------------------------------------------------------------------------------------------------------------------------------------------------------------------------------------------------------------------------------------------------------------------------------------------------------------------------------------------------------------------------------------------------------------------------------------------------------------------------------------------------------------------------------------------------------------------------------------------------------------------------------------------------------------------------------------------------------------------------------------------------------------------------------------------------------------------------------------------------------------------------------------------------------------------------------------------------------------------------------------------------------------------------------------------------------------------------------------------------------------------------------------------------------------------------------------------------------------------------------------------------------------------------------------------------------------------------------------------------------------------------------------------------------------------------------------------------------------------------------------------------------------------------------------------------------------------------------------------------------------------------------------------------------------------------------------------------------------------------------------------------------------------------------|
| 16-11-113-021-0000 | 3652 W OHIO ST | Owned by City - | RT-4 | 27 HUMBOLDT PARK | Unverified | - |
| | 623 N AVERS AVE | Owned by City - | RS-3 | 27 HUMBOLDT PARK | Unverified | |
| 17-07-329-017-0000 | 2215 W WARREN BLVD | Owned by City - | RT-4 | 27 NEAR WEST SIDE | Verified | 5/17/1994 - |
| 17-07-329-039-0000 | 2212 W MADISON ST | Owned by City Y | B1-3 | 27 NEAR WEST SIDE | Partially Verified | |
| 17-18-113-012-0000 | 2343 W ADAMS ST | Owned by City - | RM-5 | 27 NEAR WEST SIDE | Verified | 7/18/2014 - |
| 16-12-421-062-0000 | 2759 W WASHINGTON BLVD | Owned by City - | RT-4 | 27 EAST GARFIELD PARK | Verified | 3/4/1999 - |
| 16-12-421-065-0000 | 2753 W WASHINGTON BLVD | Owned by City - | RT-4 | 27 EAST GARFIELD PARK | Verified | 3/4/1999 - |
| 17-04-303-020-0000 | 1160 N LARRABEE ST | Owned by City - | C1-2 | 27 NEAR NORTH SIDE | Verified | 12/24/2003 - |
| 16-12-419-014-0000 | 2547 W MAYPOLE AVE | Owned by City - | M1-1 | 27 NEAR WEST SIDE | Verified | 5/3/1988 - |
| 16-02-329-045-0000 | 3734 W CHICAGO AVE | Owned by City - | B3-2 | 27 HUMBOLDT PARK | Unverified | - |
| 16-12-320-003-0000 | 3047 W LAKE ST | Owned by City - | M1-2 | 27 EAST GARFIELD PARK | Verified | 1/6/1999 - |
| 16-12-320-004-0000 | 3045 W LAKE ST | Owned by City - | M1-2 | 27 EAST GARFIELD PARK | Verified | 1/6/1999 - |
| 17-18-109-014-0000 | 2152 W ADAMS ST | Owned by City - | RM-5 | 27 NEAR WEST SIDE | Partially Verified | 11/18/1966 - |
| 17-18-117-030-0000 | 210 S HOYNE AVE | Owned by City - | RM-5 | 27 NEAR WEST SIDE | Verified | 11/4/1994 - |
| 16-13-108-031-0000 | 2938 W WILCOX ST | Owned by City - | RT-4 | 27 EAST GARFIELD PARK | Unverified | 11/4/1554 |
| | | | | | | - |
| 16-13-109-010-0000 | 2833 W MONROE ST | Owned by City - | RT-4 | 27 EAST GARFIELD PARK | Unverified | - |
| 16-12-427-011-0000 | 2541 W WARREN BLVD | Owned by City - | RT-4 | 27 NEAR WEST SIDE | Unverified | - |
| 16-13-201-014-0000 | 2626 W MONROE ST | Owned by City - | RM-5 | 27 EAST GARFIELD PARK | Unverified | - |
| 16-13-103-015-0000 | 2905 W MADISON ST | Owned by City - | C1-2 | 27 EAST GARFIELD PARK | Unverified | - |
| 16-13-103-040-0000 | 2900 W FIFTH AVE | Owned by City - | C1-2 | 27 EAST GARFIELD PARK | Unverified | - |
| 16-12-320-002-0000 | 3049 W LAKE ST | Owned by City - | M1-2 | 27 EAST GARFIELD PARK | Verified | 12/6/1998 - |
| 16-12-322-005-0000 | 2845 W LAKE ST | Owned by City - | M1-2 | 27 EAST GARFIELD PARK | Unverified | - |
| 16-13-106-010-0000 | 2821 W FIFTH AVE | Owned by City - | C1-2 | 27 EAST GARFIELD PARK | Unverified | - |
| 17-07-320-004-0000 | 2345 W MAYPOLE AVE | Owned by City - | C1-2 | 27 NEAR WEST SIDE | Unverified | - |
| 16-13-203-003-0000 | 2453 W MADISON ST | Owned by City - | B3-3 | 27 NEAR WEST SIDE | Unverified | - |
| 16-13-205-032-0000 | 2622 W WILCOX ST | Owned by City - | M1-2 | 27 EAST GARFIELD PARK | Unverified | - |
| 16-13-209-011-0000 | 2635 W WILCOX ST | Owned by City - | M1-2 | 27 EAST GARFIELD PARK | Unverified | - |
| 16-13-209-013-0000 | 2629 W WILCOX ST | Owned by City - | M1-2 | 27 EAST GARFIELD PARK | Unverified | = = |
| 16-13-209-014-0000 | 2621 W WILCOX ST | Owned by City - | M1-2 | 27 EAST GARFIELD PARK | Unverified | - |
| 16-12-312-021-0000 | 3118 W LAKE ST | Owned by City - | M1-3 | 27 EAST GARFIELD PARK | Unverified | _ |
| 16-12-312-035-0000 | 216 N ALBANY AVE | Owned by City - | RT-4 | 27 EAST GARFIELD PARK | Unverified | _ |
| 16-12-416-016-0000 | 2523 W LAKE ST | Owned by City - | PMD 4 | 27 NEAR WEST SIDE | Unverified | _ |
| 16-12-416-036-0000 | 2540 W MAYPOLE AVE | Owned by City - | PMD 4 | 27 NEAR WEST SIDE | Unverified | _ |
| 16-13-121-005-0000 | 2947 W JACKSON BLVD | Owned by City - | RT-4 | 27 EAST GARFIELD PARK | Unverified | |
| 16-12-416-011-0000 | 2547 W JACKSON BEVB 2547 W LAKE ST | | PMD 4 | 27 NEAR WEST SIDE | Partially Verified | 4/9/1986 - |
| 16-02-321-046-0000 | 902 N RIDGEWAY AVE | Owned by City - Owned by City - | RS-3 | 27 HUMBOLDT PARK | Unverified | 4/3/1380 - |
| | | , , | R3-3 B3-2 | 27 HUMBOLDT PARK | | - |
| 16-12-106-008-0000 | 525 N KEDZIE AVE | | | | Unverified | - |
| 16-11-123-004-0000 | 3713 W OHIO ST | Owned by City - | RT-4 | 27 HUMBOLDT PARK | Unverified | |
| 16-12-428-035-0000 | 2433 W WARREN BLVD | Owned by City - | RM-5 | 27 NEAR WEST SIDE | Partially Verified | 06/16/1888 - |
| 16-13-209-039-0000 | 2606 W ADAMS ST | Owned by City - | PD 843 | 27 EAST GARFIELD PARK | Unverified | - |
| 16-13-122-029-0000 | 2910 W VAN BUREN ST | Owned by City - | C1-3 | 27 EAST GARFIELD PARK | Verified | 12/12/1975 - |
| 16-11-202-001-0000 | 3457 W CHICAGO AVE | Owned by City - | B3-1 | 27 HUMBOLDT PARK | Unverified | = = |
| 16-12-416-042-0000 | 2526 W MAYPOLE AVE | Owned by City - | PMD 4 | 27 NEAR WEST SIDE | Unverified | - |
| 16-12-416-008-0000 | 2555 W LAKE ST | Owned by City - | PMD 4 | 27 NEAR WEST SIDE | Unverified | - |
| 16-11-207-019-0000 | 708 N KEDZIE AVE | Owned by City - | B3-2 | 27 HUMBOLDT PARK | Unverified | - |
| 16-12-416-051-0000 | 2567 W MAYPOLE AVE | Owned by City - | M1-1 | 27 NEAR WEST SIDE | Partially Verified | 7/15/2004 - |
| 16-12-317-010-0000 | 3131 W LAKE ST | Owned by City - | C3-1 | 27 EAST GARFIELD PARK | Unverified | - |
| 16-11-131-021-0000 | 413 N RIDGEWAY AVE | Owned by City - | RT-4 | 27 HUMBOLDT PARK | Partially Verified | 9/26/1979 - |
| 16-12-109-009-0000 | 425 N KEDZIE AVE | Owned by City - | B3-2 | 27 HUMBOLDT PARK | Partially Verified | 4/17/1995 - |
| 16-11-132-006-0000 | 445 N LAWNDALE AVE | Owned by City - | RT-4 | 27 HUMBOLDT PARK | Unverified | - |
| 16-11-226-006-0000 | 3433 W FRANKLIN BLVD | Owned by City - | RM-5 | 27 HUMBOLDT PARK | Verified | 3/19/1997 - |
| 16-11-132-004-0000 | 3653 W FERDINAND ST | Owned by City - | RT-4 | 27 HUMBOLDT PARK | Partially Verified | 3/30/1972 - |
| 16-11-124-030-0000 | 546 N MONTICELLO AVE | Owned by City - | RT-4 | 27 HUMBOLDT PARK | Unverified | - |
| 16-11-124-028-0000 | 552 N MONTICELLO AVE | Owned by City - | RT-4 | 27 HUMBOLDT PARK | Unverified | _ |
| 16-11-114-023-0000 | 652 N RIDGEWAY AVE | Owned by City - | RT-4 | 27 HUMBOLDT PARK | Unverified | _ |
| 16-11-210-041-0000 | 651 N ST LOUIS AVE | Owned by City - | RS-3 | 27 HUMBOLDT PARK | Partially Verified | 7/9/2018 - |
| 16-11-200-009-0000 | 731 N CENTRAL PARK AVE | | RT-4 | 27 HUMBOLDT PARK | Unverified | 7/3/2018 - |
| | | Owned by City - | RT-4 | 27 HUMBOLDT PARK | | - |
| 16-11-116-023-0000 | 3648 W OHIO ST | Owned by City - | RS-3 | 27 HUMBOLDT PARK | Unverified | |
| 16-12-108-011-0000 | 529 N ALBANY AVE | Owned by City - | | | Unverified | - |
| 16-12-307-005-0000 | 2848 W FULTON ST | Owned by City - | RT-4 | 27 EAST GARFIELD PARK | Unverified | - |
| 17-17-102-006-0000 | 1451 W MADISON ST | Owned by City Y | C2-2 | 27 NEAR WEST SIDE | Partially Verified | - |
| 17-17-102-024-0000 | 24 S LOOMIS ST | Owned by City Y | C2-2 | 27 NEAR WEST SIDE | Partially Verified | - |
| 17-17-102-041-0000 | 1416 W MONROE ST | Owned by City Y | C2-2 | 27 NEAR WEST SIDE | Partially Verified | - |
| 17-17-102-009-0000 | 1429 W MADISON ST | Owned by City Y | C2-2 | 27 NEAR WEST SIDE | Partially Verified | - |
| 17-18-103-025-0000 | 2055 W MADISON ST | Owned by City - | B1-3 | 27 NEAR WEST SIDE | Verified | 2/23/1990 - |
| 17-17-102-011-0000 | 1419 W MADISON ST | Owned by City Y | C2-2 | | Partially Verified | |
| 17-07-329-036-0000 | 2218 W MADISON ST | Owned by City Y | | 27 NEAR WEST SIDE | | |
| 17-17-102-018-0000 | | | RT-4 | 27 NEAR WEST SIDE | Partially Verified | - |
| 17-17-102-018-0000 | 1401 W MADISON ST | Owned by City Y | RT-4 C2-2 | 27 NEAR WEST SIDE 27 NEAR WEST SIDE | | |
| 16-13-202-002-0000 | 1401 W MADISON ST 2565 W MADISON ST | | | 27 NEAR WEST SIDE | Partially Verified | 10/22/1998 - |
| 16-13-202-002-0000 16-02-329-019-0000 | 2565 W MADISON ST 854 N RIDGEWAY AVE | Owned by City Y Owned by City - Owned by City - | C2-2 C1-2 RM-5 | 27 NEAR WEST SIDE 27 NEAR WEST SIDE 27 NEAR WEST SIDE 27 HUMBOLDT PARK | Partially Verified Partially Verified Verified Unverified | 10/22/1998 - |
| 16-13-202-002-0000 16-02-329-019-0000 16-12-320-006-0000 | 2565 W MADISON ST 854 N RIDGEWAY AVE 3035 W LAKE ST | Owned by City - Owned by City - Owned by City - Owned by City - | C2-2 C1-2 RM-5 M1-2 | 27 NEAR WEST SIDE 27 NEAR WEST SIDE 27 NEAR WEST SIDE 27 HUMBOLDT PARK 27 EAST GARFIELD PARK | Partially Verified Partially Verified Verified Unverified Verified | |
| 16-13-202-002-0000 16-02-329-019-0000 16-12-320-006-0000 16-02-313-036-0000 | 2565 W MADISON ST 854 N RIDGEWAY AVE 3035 W LAKE ST 1024 N RIDGEWAY AVE | Owned by City Y Owned by City - Owned by City - Owned by City - Owned by City - | C2-2 C1-2 RM-5 M1-2 RS-3 | 27 NEAR WEST SIDE 27 NEAR WEST SIDE 27 NEAR WEST SIDE 27 HUMBOLDT PARK 27 EAST GARFIELD PARK 27 HUMBOLDT PARK | Partially Verified Partially Verified Verified Unverified Verified Unverified Unverified | 10/22/1998 - - - 1/6/1999 - |
| 16-13-202-002-0000 16-02-329-019-0000 16-12-320-006-0000 | 2565 W MADISON ST 854 N RIDGEWAY AVE 3035 W LAKE ST 1024 N RIDGEWAY AVE 2120 W MONROE ST | Owned by City Y Owned by City - | C2-2 C1-2 RM-5 M1-2 RS-3 PD 575 | 27 NEAR WEST SIDE 27 NEAR WEST SIDE 27 NEAR WEST SIDE 27 HUMBOLDT PARK 27 EAST GARFIELD PARK | Partially Verified Partially Verified Verified Unverified Verified Unverified Partially Verified | 10/22/1998 - |
| 16-13-202-002-0000 16-02-329-019-0000 16-12-320-006-0000 16-02-313-036-0000 17-18-102-051-0000 16-13-201-008-0000 | 2565 W MADISON ST 884 N RIDGEWAY AVE 3035 W LAKE ST 1024 N RIDGEWAY AVE 2120 W MONROE ST 2662 W MONROE ST | Owned by City Y Owned by City - | C2-2 C1-2 RM-5 M1-2 RS-3 PD 575 RM-5 | 27 NEAR WEST SIDE 27 NEAR WEST SIDE 27 NEAR WEST SIDE 27 HUMBOLDT PARK 27 EAST GARFIELD PARK 27 HUMBOLDT PARK 27 NEAR WEST SIDE 27 EAST GARFIELD PARK | Partially Verified Partially Verified Verified Unverified Verified Unverified Partially Verified Unverified | 10/22/1998 - - - 1/6/1999 - |
| 16-13-202-002-0000 16-02-329-019-0000 16-12-320-006-0000 16-02-313-036-0000 17-18-102-051-0000 | 2565 W MADISON ST 854 N RIDGEWAY AVE 3035 W LAKE ST 1024 N RIDGEWAY AVE 2120 W MONROE ST | Owned by City Y Owned by City - | C2-2 C1-2 RM-5 M1-2 RS-3 PD 575 | 27 NEAR WEST SIDE 27 NEAR WEST SIDE 27 NEAR WEST SIDE 27 HUMBOLDT PARK 27 EAST GARFIELD PARK 27 HUMBOLDT PARK 27 HUMBOLDT PARK 27 NEAR WEST SIDE | Partially Verified Partially Verified Verified Unverified Verified Unverified Partially Verified | 10/22/1998 - - - 1/6/1999 - |
| 16-13-202-002-0000 16-02-329-019-0000 16-12-320-006-0000 16-02-313-036-0000 17-18-102-051-0000 16-13-201-008-0000 | 2565 W MADISON ST 884 N RIDGEWAY AVE 3035 W LAKE ST 1024 N RIDGEWAY AVE 2120 W MONROE ST 2662 W MONROE ST | Owned by City Y Owned by City - | C2-2 C1-2 RM-5 M1-2 RS-3 PD 575 RM-5 | 27 NEAR WEST SIDE 27 NEAR WEST SIDE 27 NEAR WEST SIDE 27 HUMBOLDT PARK 27 EAST GARFIELD PARK 27 HUMBOLDT PARK 27 NEAR WEST SIDE 27 EAST GARFIELD PARK | Partially Verified Partially Verified Verified Unverified Verified Unverified Partially Verified Unverified | 10/22/1998 - - - 1/6/1999 - |
| 16-13-202-002-0000 16-02-329-019-0000 16-12-320-006-0000 16-02-313-036-0000 17-18-102-051-0000 16-13-201-008-0000 16-13-103-011-0000 | 2565 W MADISON ST 854 N RIDGEWAY AVE 3035 W LAKE ST 1024 N RIDGEWAY AVE 2120 W MONROE ST 2662 W MONROE ST 2921 W MADISON ST | Owned by City Y Owned by City - | C2-2 C1-2 RM-5 M1-2 RS-3 PD 575 RM-5 C1-2 | 27 NEAR WEST SIDE 27 NEAR WEST SIDE 27 NEAR WEST SIDE 27 HUMBOLDT PARK 27 EAST GARFIELD PARK 27 NEAR WEST SIDE 27 HUMBOLDT PARK 27 NEAR WEST SIDE 27 EAST GARFIELD PARK 27 EAST GARFIELD PARK 27 EAST GARFIELD PARK | Partially Verified Partially Verified Verified Unverified Verified Unverified Partially Verified Unverified Unverified | 10/22/1998 - - - 1/6/1999 - |
| 16-13-202-002-0000 16-02-329-019-0000 16-12-320-006-0000 16-02-313-036-0000 17-18-102-051-0000 16-13-201-008-0000 16-13-103-011-0000 16-13-103-012-0000 | 2565 W MADISON ST 854 N RIDGEWAY AVE 3035 W LAKE ST 1024 N RIDGEWAY AVE 2120 W MONROE ST 2662 W MONROE ST 2921 W MADISON ST 2915 W MADISON ST | Owned by City | C2-2 C1-2 RM-5 M1-2 RS-3 PD 575 RM-5 C1-2 | 27 NEAR WEST SIDE 27 NEAR WEST SIDE 27 NEAR WEST SIDE 27 HUMBOLDT PARK 27 EAST GARFIELD PARK 27 HUMBOLDT PARK 27 NEAR WEST SIDE 27 EAST GARFIELD PARK | Partially Verified Partially Verified Verified Unverified Verified Unverified Partially Verified Unverified Unverified Unverified Unverified Unverified | 10/22/1998 - 1/6/1999 - 1/6/1999 - 4/6/1970 |
| 16-13-202-002-0000 16-02-329-019-0000 16-12-320-006-0000 16-02-313-036-0000 17-18-102-051-0000 16-13-201-008-0000 16-13-103-011-0000 16-13-103-011-0000 16-13-201-015-0000 | 2565 W MADISON ST 854 N RIDGEWAY AVE 3035 W LAKE ST 1024 N RIDGEWAY AVE 2120 W MONROE ST 2662 W MONROE ST 2921 W MADISON ST 2915 W MADISON ST 2624 W MONROE ST | Owned by City Y Owned by City - | C2-2 C1-2 RM-5 M1-2 RS-3 PD 575 RM-5 C1-2 C1-2 RM-5 | 27 NEAR WEST SIDE 27 NEAR WEST SIDE 27 NEAR WEST SIDE 27 HUMBOLDT PARK 27 EAST GARFIELD PARK 27 HUMBOLDT PARK 27 HEAR WEST SIDE 27 EAST GARFIELD PARK | Partially Verified Partially Verified Verified Unverified Verified Unverified Partially Verified Unverified Unverified Unverified Unverified Unverified Unverified Unverified | 10/22/1998 - 1/6/1999 - 1/6/1999 - 4/6/1970 |
| 16-13-202-002-0000 16-02-329-019-0000 16-12-320-006-0000 16-02-313-036-0000 17-18-102-051-0000 16-13-201-008-0000 16-13-103-011-0000 16-13-103-012-0000 16-13-103-014-0000 16-13-103-014-0000 | 2565 W MADISON ST 854 N RIDGEWAY AVE 3035 W LAKE ST 1024 N RIDGEWAY AVE 2120 W MONROE ST 2662 W MONROE ST 2921 W MADISON ST 2915 W MADISON ST 2915 W MADISON ST 2624 W MONROE ST 2999 W MADISON ST | Owned by City Y Owned by City - | C2-2 C1-2 RM-5 M1-2 RS-3 PD 575 RM-5 C1-2 C1-2 RM-5 C1-2 | 27 NEAR WEST SIDE 27 NEAR WEST SIDE 27 NEAR WEST SIDE 27 HUMBOLDT PARK 27 EAST GARFIELD PARK 27 NEAR WEST SIDE 27 HUMBOLDT PARK 27 NEAR WEST SIDE 27 EAST GARFIELD PARK | Partially Verified Partially Verified Verified Unverified Verified Unverified Partially Verified Unverified | 10/22/1998 - 1/6/1999 - 1/6/1999 - 4/6/1970 |
| 16-13-202-002-0000 16-02-329-019-0000 16-02-313-030-0000 17-18-102-051-0000 16-13-201-008-0000 16-13-103-011-0000 16-13-103-012-0000 16-13-103-011-0000 16-13-103-011-0000 16-13-201-015-0000 16-13-201-015-0000 16-13-202-000000 | 2565 W MADISON ST 854 N RIDGEWAY AVE 3035 W LAKE ST 1024 N RIDGEWAY AVE 2120 W MONROE ST 2662 W MONROE ST 2921 W MADISON ST 2915 W MADISON ST 2624 W MONROE ST 2909 W MADISON ST 2624 W MONROE ST 2909 W MONROE ST 2843 W LAKE ST | Owned by City 9 Owned by City - | C2-2 C1-2 RM-5 M1-2 RS-3 PD 575 RM-5 C1-2 C1-2 RM-5 C1-2 RM-5 M1-2 | 27 NEAR WEST SIDE 27 NEAR WEST SIDE 27 NEAR WEST SIDE 27 HUMBOLDT PARK 27 EAST GARFIELD PARK 27 HUMBOLDT PARK 27 HUMBOLDT PARK 27 NEAR WEST SIDE 27 EAST GARFIELD PARK | Partially Verified Partially Verified Verified Unverified Verified Unverified Partially Verified Unverified | 10/22/1998 - 1/6/1999 - 1/6/1999 - 4/6/1970 |
| 16-13-202-002-0000 16-02-329-019-0000 16-02-313-036-0000 17-18-102-051-0000 16-13-101-008-0000 16-13-103-011-0000 16-13-103-011-0000 16-13-103-012-0000 16-13-103-014-0000 16-13-201-016-0000 16-13-201-016-0000 16-13-201-016-0000 16-13-322-006-0000 16-13-103-046-0000 | 2565 W MADISON ST 854 N RIDGEWAY AVE 3035 W LAKE ST 1024 N RIDGEWAY AVE 2120 W MONROE ST 2662 W MONROE ST 2921 W MADISON ST 2915 W MADISON ST 2915 W MADISON ST 2924 W MONROE ST 2909 W MADISON ST 2622 W MONROE ST 2832 W L | Owned by City | C2-2 C1-2 RM-5 M1-2 RS-3 PD 575 RM-5 C1-2 C1-2 RM-5 C1-2 RM-5 C1-2 RM-5 C1-2 | 27 NEAR WEST SIDE 27 NEAR WEST SIDE 27 NEAR WEST SIDE 27 HUMBOLDT PARK 27 EAST GARFIELD PARK 27 HUMBOLDT PARK 27 NEAR WEST SIDE 28 EAST GARFIELD PARK 27 EAST GARFIELD PARK 27 EAST GARFIELD PARK 27 EAST GARFIELD PARK 28 EAST GARFIELD PARK 29 EAST GARFIELD PARK 21 EAST GARFIELD PARK 22 EAST GARFIELD PARK 23 EAST GARFIELD PARK 24 EAST GARFIELD PARK 25 EAST GARFIELD PARK 26 EAST GARFIELD PARK 27 EAST GARFIELD PARK 27 EAST GARFIELD PARK 28 EAST GARFIELD PARK 29 EAST GARFIELD PARK 21 EAST GARFIELD PARK 21 EAST GARFIELD PARK 21 EAST GARFIELD PARK 22 EAST GARFIELD PARK 23 EAST GARFIELD PARK 24 EAST GARFIELD PARK 25 EAST GARFIELD PARK 26 EAST GARFIELD PARK 27 EAST GARFIELD PARK | Partially Verified Partially Verified Verified Unverified Verified Unverified Unverified Unverified Unverified Unverified Unverified Unverified Unverified Unverified Unverified Unverified Unverified Unverified Unverified Unverified Unverified Unverified Unverified Unverified Unverified Unverified Unverified Unverified Unverified Unverified Unverified Unverified Unverified Unverified Unverified Unverified Unverified Unverified Unverified Unverified Unverified Unverified Unverified Unverified Unverified Unverified Unverified Unverified Unverified Unverified Unverified Unverified Unverified Unverified Unverified Unverified Unverified Unverified Unverified Unverified Unverified Unverified Unverified Unverified Unverified Unverified Unverified Unverified Unverified Unverified Unverified Unverified Unverified Unverified Unverified Unverified Unverified Unverified Unverified Unverified Unverified Unverified Unverified Unverified Unverified Unverified Unverified Unverified Unverified Unverified Unverified Unverified Unverified Unverified Unverified Unverified Unverified Unverified Unverified Unverified Unverified Unverified Unverified Unverified Unverified Unverified Unverified Unverified Unverified Unverified Unverified Unverified Unverified Unverified Unverified Unverified Unverified Unverified Unverified Unverified Unverified Unverified Unverified Unverified Unverified Unverified Unverified Unverified Unverified Unverified Unverified Unverified Unverified Unverified Unverified Unverified Unverified Unverified Unverified Unverified Unverified Unverified Unverified Unverified Unverified Unverified Unverified Unverified Unverified Unverified Unverified Unverified Unverified Unverified Unverified Unverified Unverified Unverified Unverified Unverified Unverified Unverified Unverified Unverified Unverified Unverified Unverified Unverified Unverified Unveri | 10/22/1998 - 1/6/1999 - 1/6/1999 - 4/6/1970 |
| 16-13-202-002-0000 16-02-329-019-0000 16-02-313-036-0000 17-18-102-051-0000 16-13-201-008-0000 16-13-103-011-0000 16-13-201-010-0000 16-13-201-015-0000 16-13-201-015-0000 16-13-201-015-0000 16-13-201-016-0000 16-13-201-016-0000 16-13-103-046-0000 16-13-105-001-0000 | 2565 W MADISON ST 854 N RIDGEWAY AVE 3035 W LAKE ST 1024 N RIDGEWAY AVE 2120 W MONROE ST 2662 W MONROE ST 2911 W MADISON ST 2915 W MADISON ST 2915 W MADISON ST 2624 W MONROE ST 2909 W MADISON ST 2622 W MONROE ST 2843 W LAKE ST 2855 W MADISON ST 2855 W MADISON ST | Owned by City | C2-2 C1-2 RM-5 M1-2 RS-3 PD 575 RM-5 C1-2 C1-2 RM-5 C1-2 RM-5 C1-2 RM-5 C1-2 | 27 NEAR WEST SIDE 27 NEAR WEST SIDE 27 NEAR WEST SIDE 27 NEAR WEST SIDE 27 HUMBOLDT PARK 27 EAST GARRIELD PARK 27 NEAR WEST SIDE 27 EAST GARRIELD PARK 28 EAST GARRIELD PARK 29 EAST GARRIELD PARK 21 EAST GARRIELD PARK 22 EAST GARRIELD PARK 23 EAST GARRIELD PARK 24 EAST GARRIELD PARK 25 EAST GARRIELD PARK 26 EAST GARRIELD PARK 27 EAST GARRIELD PARK 27 EAST GARRIELD PARK 28 EAST GARRIELD PARK 29 EAST GARRIELD PARK 21 EAST GARRIELD PARK 21 EAST GARRIELD PARK 21 EAST GARRIELD PARK | Partially Verified Partially Verified Verified Unverified Verified Unverified Partially Verified Unverified | 10/22/1998 - 1/6/1999 - 1/6/1999 - 4/6/1970 |
| 16-13-202-002-0000 16-02-329-019-0000 16-12-320-006-0000 16-02-313-036-0000 17-18-102-051-0000 16-13-103-011-0000 16-13-103-011-0000 16-13-103-011-0000 16-13-201-015-0000 16-13-201-015-0000 16-13-201-015-0000 16-13-103-014-0000 16-13-103-014-0000 16-13-103-010-0000 16-13-103-010-0000 17-07-319-016-0000 | 2565 W MADISON ST 854 N RIDGEWAY AVE 3035 W LAKE ST 1024 N RIDGEWAY AVE 2120 W MONROE ST 2662 W MONROE ST 2921 W MADISON ST 2915 W MADISON ST 2915 W MADISON ST 2624 W MONROE ST 2909 W MADISON ST 2624 W MONROE ST 2909 W MADISON ST 2622 W MONROE ST 2843 W LAKE ST 2957 W MADISON ST 2855 W MADISON ST 2007 W LAKE ST | Owned by City | C2-2 C1-2 RM-5 M1-2 RS-3 PD 575 RM-5 C1-2 C1-2 RM-5 C1-2 RM-5 C1-2 RM-5 C1-2 | 27 NEAR WEST SIDE 27 NEAR WEST SIDE 27 NEAR WEST SIDE 27 HUMBOLDT PARK 27 EAST GARFIELD PARK 27 HUMBOLDT PARK 27 NEAR WEST SIDE 28 EAST GARFIELD PARK 27 EAST GARFIELD PARK 27 EAST GARFIELD PARK 27 EAST GARFIELD PARK 28 EAST GARFIELD PARK 29 EAST GARFIELD PARK 21 EAST GARFIELD PARK 22 EAST GARFIELD PARK 23 EAST GARFIELD PARK 24 EAST GARFIELD PARK 25 EAST GARFIELD PARK 26 EAST GARFIELD PARK 27 EAST GARFIELD PARK 27 EAST GARFIELD PARK 28 EAST GARFIELD PARK 29 EAST GARFIELD PARK 21 EAST GARFIELD PARK 21 EAST GARFIELD PARK 21 EAST GARFIELD PARK 22 EAST GARFIELD PARK 23 EAST GARFIELD PARK 24 EAST GARFIELD PARK 25 EAST GARFIELD PARK 26 EAST GARFIELD PARK 27 EAST GARFIELD PARK | Partially Verified Partially Verified Verified Unverified Verified Unverified Unverified Unverified Unverified Unverified Unverified Unverified Unverified Unverified Unverified Unverified Unverified Unverified Unverified Unverified Unverified Unverified Unverified Unverified Unverified Unverified Unverified Unverified Unverified Unverified Unverified Unverified Unverified Unverified Unverified Unverified Unverified Unverified Unverified Unverified Unverified Unverified Unverified Unverified Unverified Unverified Unverified Unverified Unverified Unverified Unverified Unverified Unverified Unverified Unverified Unverified Unverified Unverified Unverified Unverified Unverified Unverified Unverified Unverified Unverified Unverified Unverified Unverified Unverified Unverified Unverified Unverified Unverified Unverified Unverified Unverified Unverified Unverified Unverified Unverified Unverified Unverified Unverified Unverified Unverified Unverified Unverified Unverified Unverified Unverified Unverified Unverified Unverified Unverified Unverified Unverified Unverified Unverified Unverified Unverified Unverified Unverified Unverified Unverified Unverified Unverified Unverified Unverified Unverified Unverified Unverified Unverified Unverified Unverified Unverified Unverified Unverified Unverified Unverified Unverified Unverified Unverified Unverified Unverified Unverified Unverified Unverified Unverified Unverified Unverified Unverified Unverified Unverified Unverified Unverified Unverified Unverified Unverified Unverified Unverified Unverified Unverified Unverified Unverified Unverified Unverified Unverified Unverified Unverified Unverified Unverified Unverified Unverified Unverified Unverified Unverified Unverified Unverified Unverified Unverified Unverified Unverified Unverified Unverified Unverified Unverified Unverified Unverified Unverified Unveri | 10/22/1998 - 1/6/1999 - 1/6/1999 - 4/6/1970 |
| 16-13-202-002-0000 16-02-329-019-0000 16-02-313-036-0000 17-18-102-051-0000 16-13-201-008-0000 16-13-103-011-0000 16-13-201-010-0000 16-13-201-015-0000 16-13-201-015-0000 16-13-201-015-0000 16-13-201-016-0000 16-13-201-016-0000 16-13-103-046-0000 16-13-105-001-0000 | 2565 W MADISON ST 854 N RIDGEWAY AVE 3035 W LAKE ST 1024 N RIDGEWAY AVE 2120 W MONROE ST 2662 W MONROE ST 2911 W MADISON ST 2915 W MADISON ST 2915 W MADISON ST 2624 W MONROE ST 2909 W MADISON ST 2622 W MONROE ST 2843 W LAKE ST 2855 W MADISON ST 2855 W MADISON ST | Owned by City | C2-2 C1-2 RM-5 M1-2 RS-3 PD 575 RM-5 C1-2 C1-2 RM-5 M1-2 C1-2 C1-2 C1-2 C1-2 C1-2 | 27 NEAR WEST SIDE 27 NEAR WEST SIDE 27 NEAR WEST SIDE 27 NEAR WEST SIDE 27 HUMBOLDT PARK 27 EAST GARFIELD PARK 27 HUMBOLDT PARK 27 HUMBOLDT PARK 27 EAST GARFIELD PARK 28 EAST GARFIELD PARK 29 EAST GARFIELD PARK 21 EAST GARFIELD PARK | Partially Verified Verified Verified Unverified | 10/22/1998 - 1/6/1999 - 1/6/1999 - 4/6/1970 |
| 16-13-202-002-0000 16-02-329-019-0000 16-02-313-036-0000 17-18-102-051-0000 16-13-103-011-0000 16-13-103-011-0000 16-13-103-011-0000 16-13-103-012-0000 16-13-103-014-0000 16-13-201-016-0000 16-13-201-016-0000 16-13-103-046-0000 16-13-105-001-00000 16-13-105-001-00000 16-13-105-001-00000 16-13-105-001-00000 16-12-427-053-00000 | 2565 W MADISON ST 854 N RIDGEWAY AVE 3035 W LAKE ST 1024 N RIDGEWAY AVE 2120 W MONROE ST 2662 W MONROE ST 2921 W MADISON ST 2915 W MADISON ST 2915 W MADISON ST 2924 W MONROE ST 2909 W MADISON ST 2622 W MONROE ST 2843 W LAKE ST 2957 W MADISON ST 2855 W MADISON ST 2855 W MADISON ST 2007 W LAKE ST 24 N CAMPBELL AVE | Owned by City | C2-2 C1-2 RM-5 M1-2 RS-3 PD 575 RM-5 C1-2 C1-2 RM-5 C1-2 RM-5 C1-2 C1-2 C1-2 C1-2 C1-2 C1-2 C1-2 C1-2 | 27 NEAR WEST SIDE 27 NEAR WEST SIDE 27 NEAR WEST SIDE 27 HUMBOLDT PARK 27 EAST GARFIELD PARK 27 NEAR WEST SIDE 27 HUMBOLDT PARK 27 NEAR WEST SIDE 27 EAST GARFIELD PARK 28 EAST GARFIELD PARK 29 EAST GARFIELD PARK 21 EAST GARFIELD PARK 22 EAST GARFIELD PARK 23 EAST GARFIELD PARK 24 EAST GARFIELD PARK 26 EAST GARFIELD PARK 27 EAST GARFIELD PARK 28 EAST GARFIELD PARK 29 EAST GARFIELD PARK 21 EAST GARFIELD PARK 21 EAST GARFIELD PARK 22 EAST GARFIELD PARK 23 EAST GARFIELD PARK 24 EAST GARFIELD PARK 25 EAST GARFIELD PARK 26 EAST GARFIELD PARK 27 EAST GARFIELD PARK 28 EAST GARFIELD PARK 29 EAST GARFIELD PARK 21 EAST GARFIELD PARK 21 EAST GARFIELD PARK 22 EAST GARFIELD PARK 23 EAST GARFIELD PARK 24 EAST GARFIELD PARK 25 EAST GARFIELD PARK 26 EAST GARFIELD PARK 27 EAST GARFIELD PARK 28 EAST GARFIELD PARK 29 EAST GARFIELD PARK 21 EAST GARFIELD PARK 21 EAST GARFIELD PARK 21 EAST GARFIELD PARK 21 EAST GARFIELD PARK 22 EAST GARFIELD PARK 23 EAST GARFIELD PARK 24 EAST GARFIELD PARK 25 EAST GARFIELD PARK 26 EAST GARFIELD PARK 27 EAST GARFIELD PARK 27 EAST GARFIELD PARK 28 EAST GARFIELD PARK 29 EAST GARFIELD PARK 21 EAST GARFIELD PARK 21 EAST GARFIELD PARK 21 EAST GARFIELD PARK 21 EAST GARFIELD PARK 22 EAST GARFIELD PARK 23 EAST GARFIELD PARK 24 EAST GARFIELD PARK 25 EAST GARFIELD PARK 26 EAST GARFIELD PARK 27 EAST GARFIELD PARK 27 EAST GARFIELD PARK 28 EAST GARFIELD PARK 29 EAST GARFIELD PARK 21 EAST | Partially Verified Verified Verified Unverified | 10/22/1998 - 1/6/1999 - 1/6/1999 - 1/6/1999 - 1/6/1990 - 1/6/1990 - 1/6/1990 - 1/6/1990 - 1/6/1990 - 1/6/1990 - 1/6/1990 - 1/6/1990 - 1/6/1990 - 1/6/1990 - 1/6/1990 - 1/6/1990 - 1/6/1990 - 1/6/1990 - 1/6/1990 - 1/6/1990 - 1/6/1990 - 1/6/1990 - 1/6/1990 - 1/6/1990 - 1/6/1990 - 1/6/1990 - 1/6/1990 - 1/6/1990 - 1/6/1990 - 1/6/1990 - 1/6/1990 - 1/6/1990 - 1/6/1990 - 1/6/1990 - 1/6/1990 - 1/6/1990 - 1/6/1990 - 1/6/1990 - 1/6/1990 - 1/6/1990 - 1/6/1990 - 1/6/1990 - 1/6/1990 - 1/6/1990 - 1/6/1990 - 1/6/1990 - 1/6/1990 - 1/6/1990 - 1/6/1990 - 1/6/1990 - 1/6/1990 - 1/6/1990 - 1/6/1990 - 1/6/1990 - 1/6/1990 - 1/6/1990 - 1/6/1990 - 1/6/1990 - 1/6/1990 - 1/6/1990 - 1/6/1990 - 1/6/1990 - 1/6/1990 - 1/6/1990 - 1/6/1990 - 1/6/1990 - 1/6/1990 - 1/6/1990 - 1/6/1990 - 1/6/1990 - 1/6/1990 - 1/6/1990 - 1/6/1990 - 1/6/1990 - 1/6/1990 - 1/6/1990 - 1/6/1990 - 1/6/1990 - 1/6/1990 - 1/6/1990 - 1/6/1990 - 1/6/1990 - 1/6/1990 - 1/6/1990 - 1/6/1990 - 1/6/1990 - 1/6/1990 - 1/6/1990 - 1/6/1990 - 1/6/1990 - 1/6/1990 - 1/6/1990 - 1/6/1990 - 1/6/1990 - 1/6/1990 - 1/6/1990 - 1/6/1990 - 1/6/1990 - 1/6/1990 - 1/6/1990 - 1/6/1990 - 1/6/1990 - 1/6/1990 - 1/6/1990 - 1/6/1990 - 1/6/1990 - 1/6/1990 - 1/6/1990 - 1/6/1990 - 1/6/1990 - 1/6/1990 - 1/6/1990 - 1/6/1990 - 1/6/1990 - 1/6/1990 - 1/6/1990 - 1/6/1990 - 1/6/1990 - 1/6/1990 - 1/6/1990 - 1/6/1990 - 1/6/1990 - 1/6/1990 - 1/6/1990 - 1/6/1990 - 1/6/1990 - 1/6/1990 - 1/6/1990 - 1/6/1990 - 1/6/1990 - 1/6/1990 - 1/6/1990 - 1/6/1990 - 1/6/1990 - 1/6/1990 - 1/6/1990 - 1/6/1990 - 1/6/1990 - 1/6/1990 - 1/6/1990 - 1/6/1990 - 1/6/1990 - 1/6/1990 - 1/6/1990 - 1/6/1990 - 1/6/1990 - 1/6/1990 - 1/6/1990 - 1/6/1990 - 1/6/1990 - 1/6/1990 - 1/6/1990 - 1/6/1990 - 1/6/1990 - 1/6/1990 - 1/6/1990 - 1/6/1990 - 1/6/1990 - 1/6/1990 - 1/6/1990 - 1/6/1990 - 1/6/1990 - 1/6/1990 - 1/6/1990 - 1/6/1990 - 1/6/1990 - 1/6/1990 - 1/6/1990 - 1/6/1990 - 1/6/1990 - 1/6/1990 - 1/6/1990 - 1/6/1990 - 1/6/1990 - 1/6/1990 - 1/6/1990 - 1/6/1990 - 1/6/1990 - 1/6/1990 - 1/6/1990 - 1/6/1990 - 1/6/1990 - 1/6/1990 - 1/6/1990 - 1/6/1990 - 1/6/1990 |
| 16-13-202-002-0000 16-02-329-019-0000 16-12-320-006-0000 16-02-313-036-0000 17-18-102-051-0000 16-13-103-011-0000 16-13-103-011-0000 16-13-103-011-0000 16-13-201-015-0000 16-13-201-015-0000 16-13-201-015-0000 16-13-103-014-0000 16-13-103-014-0000 16-13-103-010-0000 16-13-103-046-0000 16-13-103-046-0000 16-13-103-046-0000 16-13-103-040-0000 16-13-103-040-0000 16-13-103-040-0000 16-13-103-040-0000 16-13-103-040-0000 16-13-103-040-0000 16-13-103-040-0000 | 2565 W MADISON ST 854 N RIDGEWAY AVE 3035 W LAKE ST 1024 N RIDGEWAY AVE 2120 W MONROE ST 2662 W MONROE ST 2921 W MADISON ST 2915 W MADISON ST 2915 W MADISON ST 2952 W MONROE ST 2909 W MADISON ST 2624 W MONROE ST 2909 W MADISON ST 2622 W MONROE ST 2843 W LAKE ST 2957 W MADISON ST 2007 W LAKE ST 2007 W LAKE ST 24 N CAMPBELL AVE 2645 W WILCOX ST 214 N ALBANY AVE | Owned by City | C2-2 C1-2 RM-5 M1-2 RS-3 PD 575 RM-5 C1-2 C1-2 RM-5 C1-2 C1-2 C1-2 C1-2 C1-2 C1-2 C1-2 RM-1 M1-1 M1-1 | 27 NEAR WEST SIDE 27 NEAR WEST SIDE 27 NEAR WEST SIDE 27 HAMBOLDT PARK 27 EAST GARFIELD PARK 27 EAST GARFIELD PARK 27 NEAR WEST SIDE 27 EAST GARFIELD PARK 28 EAST GARFIELD PARK 29 EAST GARFIELD PARK 21 EAST GARFIELD PARK 27 EAST GARFIELD PARK 27 EAST GARFIELD PARK 28 EAST GARFIELD PARK 29 NEAR WEST SIDE 27 NEAR WEST SIDE 27 NEAR WEST SIDE 27 EAST GARFIELD PARK 28 EAST GARFIELD PARK 29 EAST GARFIELD PARK 21 EAST GARFIELD PARK | Partially Verified Verified Verified Unverified | 10/22/1998 - 1/6/1999 - 1/6/1999 - 1/6/1999 - 1/6/1990 - 1/6/1990 - 1/6/1990 - 1/6/1990 - 1/6/1990 - 1/6/1990 - 1/6/1990 - 1/6/1990 - 1/6/1990 - 1/6/1990 - 1/6/1990 - 1/6/1990 - 1/6/1990 - 1/6/1990 - 1/6/1990 - 1/6/1990 - 1/6/1990 - 1/6/1990 - 1/6/1990 - 1/6/1990 - 1/6/1990 - 1/6/1990 - 1/6/1990 - 1/6/1990 - 1/6/1990 - 1/6/1990 - 1/6/1990 - 1/6/1990 - 1/6/1990 - 1/6/1990 - 1/6/1990 - 1/6/1990 - 1/6/1990 - 1/6/1990 - 1/6/1990 - 1/6/1990 - 1/6/1990 - 1/6/1990 - 1/6/1990 - 1/6/1990 - 1/6/1990 - 1/6/1990 - 1/6/1990 - 1/6/1990 - 1/6/1990 - 1/6/1990 - 1/6/1990 - 1/6/1990 - 1/6/1990 - 1/6/1990 - 1/6/1990 - 1/6/1990 - 1/6/1990 - 1/6/1990 - 1/6/1990 - 1/6/1990 - 1/6/1990 - 1/6/1990 - 1/6/1990 - 1/6/1990 - 1/6/1990 - 1/6/1990 - 1/6/1990 - 1/6/1990 - 1/6/1990 - 1/6/1990 - 1/6/1990 - 1/6/1990 - 1/6/1990 - 1/6/1990 - 1/6/1990 - 1/6/1990 - 1/6/1990 - 1/6/1990 - 1/6/1990 - 1/6/1990 - 1/6/1990 - 1/6/1990 - 1/6/1990 - 1/6/1990 - 1/6/1990 - 1/6/1990 - 1/6/1990 - 1/6/1990 - 1/6/1990 - 1/6/1990 - 1/6/1990 - 1/6/1990 - 1/6/1990 - 1/6/1990 - 1/6/1990 - 1/6/1990 - 1/6/1990 - 1/6/1990 - 1/6/1990 - 1/6/1990 - 1/6/1990 - 1/6/1990 - 1/6/1990 - 1/6/1990 - 1/6/1990 - 1/6/1990 - 1/6/1990 - 1/6/1990 - 1/6/1990 - 1/6/1990 - 1/6/1990 - 1/6/1990 - 1/6/1990 - 1/6/1990 - 1/6/1990 - 1/6/1990 - 1/6/1990 - 1/6/1990 - 1/6/1990 - 1/6/1990 - 1/6/1990 - 1/6/1990 - 1/6/1990 - 1/6/1990 - 1/6/1990 - 1/6/1990 - 1/6/1990 - 1/6/1990 - 1/6/1990 - 1/6/1990 - 1/6/1990 - 1/6/1990 - 1/6/1990 - 1/6/1990 - 1/6/1990 - 1/6/1990 - 1/6/1990 - 1/6/1990 - 1/6/1990 - 1/6/1990 - 1/6/1990 - 1/6/1990 - 1/6/1990 - 1/6/1990 - 1/6/1990 - 1/6/1990 - 1/6/1990 - 1/6/1990 - 1/6/1990 - 1/6/1990 - 1/6/1990 - 1/6/1990 - 1/6/1990 - 1/6/1990 - 1/6/1990 - 1/6/1990 - 1/6/1990 - 1/6/1990 - 1/6/1990 - 1/6/1990 - 1/6/1990 - 1/6/1990 - 1/6/1990 - 1/6/1990 - 1/6/1990 - 1/6/1990 - 1/6/1990 - 1/6/1990 - 1/6/1990 - 1/6/1990 - 1/6/1990 - 1/6/1990 - 1/6/1990 - 1/6/1990 - 1/6/1990 - 1/6/1990 - 1/6/1990 - 1/6/1990 - 1/6/1990 - 1/6/1990 - 1/6/1990 - 1/6/1990 - 1/6/1990 - 1/6/1990 - 1/6/1990 - 1/6/1990 |
| 16-13-202-002-0000 16-02-329-019-0000 16-02-313-036-0000 17-18-102-051-0000 16-13-103-011-0000 16-13-103-011-0000 16-13-103-011-0000 16-13-103-012-0000 16-13-103-012-0000 16-13-201-015-0000 16-13-201-016-0000 16-13-201-016-0000 16-13-105-001-0000 16-13-105-001-0000 16-13-105-001-0000 16-13-105-001-0000 16-13-105-001-0000 16-13-209-007-0000 16-13-209-007-0000 16-13-223-006-0000 | 2565 W MADISON ST 854 N RIDGEWAY AVE 3035 W LAKE ST 1024 N RIDGEWAY AVE 2120 W MONROE ST 2662 W MONROE ST 2921 W MADISON ST 2915 W MADISON ST 2915 W MADISON ST 2924 W MONROE ST 2939 W MADISON ST 2622 W MONROE ST 2843 W LAKE ST 2957 W MADISON ST 2855 W MADISON ST 2855 W MADISON ST 2855 W MADISON ST 2007 W LAKE ST 24 N CAMPBELL AVE 2645 W WILCOX ST 214 N ALBANY AVE 2739 W GLADYS AVE | Owned by City | C2-2 C1-2 RM-5 M1-2 RS-3 PD 575 RM-5 C1-2 C1-2 RM-5 C1-2 C1-2 C1-2 C1-2 C1-2 C1-2 C1-2 C1-2 | 27 NEAR WEST SIDE 27 NEAR WEST SIDE 27 NEAR WEST SIDE 27 HUMBOLDT PARK 27 EAST GARFIELD PARK 27 HUMBOLDT PARK 27 NEAR WEST SIDE 28 FAST GARFIELD PARK 27 NEAR WEST SIDE 28 FAST GARFIELD PARK 27 EAST GARFIELD PARK 27 NEAR WEST SIDE 27 NEAR WEST SIDE 27 EAST GARFIELD PARK 28 FAST GARFIELD PARK 27 EAST GARFIELD PARK 28 FAST GARFIELD PARK 29 EAST GARFIELD PARK 21 EAST GARFIELD PARK | Partially Verified Verified Verified Unverified | 10/22/1998 - 1/6/1999 - 1/6/1999 - 1/6/1999 - 1/6/1990 - 1/6/1990 - 1/6/1990 - 1/6/1990 - 1/6/1990 - 1/6/1990 - 1/6/1990 - 1/6/1990 - 1/6/1990 - 1/6/1990 - 1/6/1990 - 1/6/1990 - 1/6/1990 - 1/6/1990 - 1/6/1990 - 1/6/1990 - 1/6/1990 - 1/6/1990 - 1/6/1990 - 1/6/1990 - 1/6/1990 - 1/6/1990 - 1/6/1990 - 1/6/1990 - 1/6/1990 - 1/6/1990 - 1/6/1990 - 1/6/1990 - 1/6/1990 - 1/6/1990 - 1/6/1990 - 1/6/1990 - 1/6/1990 - 1/6/1990 - 1/6/1990 - 1/6/1990 - 1/6/1990 - 1/6/1990 - 1/6/1990 - 1/6/1990 - 1/6/1990 - 1/6/1990 - 1/6/1990 - 1/6/1990 - 1/6/1990 - 1/6/1990 - 1/6/1990 - 1/6/1990 - 1/6/1990 - 1/6/1990 - 1/6/1990 - 1/6/1990 - 1/6/1990 - 1/6/1990 - 1/6/1990 - 1/6/1990 - 1/6/1990 - 1/6/1990 - 1/6/1990 - 1/6/1990 - 1/6/1990 - 1/6/1990 - 1/6/1990 - 1/6/1990 - 1/6/1990 - 1/6/1990 - 1/6/1990 - 1/6/1990 - 1/6/1990 - 1/6/1990 - 1/6/1990 - 1/6/1990 - 1/6/1990 - 1/6/1990 - 1/6/1990 - 1/6/1990 - 1/6/1990 - 1/6/1990 - 1/6/1990 - 1/6/1990 - 1/6/1990 - 1/6/1990 - 1/6/1990 - 1/6/1990 - 1/6/1990 - 1/6/1990 - 1/6/1990 - 1/6/1990 - 1/6/1990 - 1/6/1990 - 1/6/1990 - 1/6/1990 - 1/6/1990 - 1/6/1990 - 1/6/1990 - 1/6/1990 - 1/6/1990 - 1/6/1990 - 1/6/1990 - 1/6/1990 - 1/6/1990 - 1/6/1990 - 1/6/1990 - 1/6/1990 - 1/6/1990 - 1/6/1990 - 1/6/1990 - 1/6/1990 - 1/6/1990 - 1/6/1990 - 1/6/1990 - 1/6/1990 - 1/6/1990 - 1/6/1990 - 1/6/1990 - 1/6/1990 - 1/6/1990 - 1/6/1990 - 1/6/1990 - 1/6/1990 - 1/6/1990 - 1/6/1990 - 1/6/1990 - 1/6/1990 - 1/6/1990 - 1/6/1990 - 1/6/1990 - 1/6/1990 - 1/6/1990 - 1/6/1990 - 1/6/1990 - 1/6/1990 - 1/6/1990 - 1/6/1990 - 1/6/1990 - 1/6/1990 - 1/6/1990 - 1/6/1990 - 1/6/1990 - 1/6/1990 - 1/6/1990 - 1/6/1990 - 1/6/1990 - 1/6/1990 - 1/6/1990 - 1/6/1990 - 1/6/1990 - 1/6/1990 - 1/6/1990 - 1/6/1990 - 1/6/1990 - 1/6/1990 - 1/6/1990 - 1/6/1990 - 1/6/1990 - 1/6/1990 - 1/6/1990 - 1/6/1990 - 1/6/1990 - 1/6/1990 - 1/6/1990 - 1/6/1990 - 1/6/1990 - 1/6/1990 - 1/6/1990 - 1/6/1990 - 1/6/1990 - 1/6/1990 - 1/6/1990 - 1/6/1990 - 1/6/1990 - 1/6/1990 - 1/6/1990 - 1/6/1990 - 1/6/1990 - 1/6/1990 - 1/6/1990 - 1/6/1990 - 1/6/1990 - 1/6/1990 - 1/6/1990 - 1/6/1990 |
| 16-13-202-002-0000 16-02-329-019-0000 16-02-329-019-0000 16-02-313-036-0000 17-18-102-051-0000 16-13-103-011-0000 16-13-103-011-0000 16-13-103-012-0000 16-13-103-014-0000 16-13-103-014-0000 16-13-202-006-0000 16-13-103-046-0000 16-12-322-006-0000 16-13-103-046-0000 16-12-322-006-0000 16-12-322-006-0000 16-12-3232-006-0000 16-12-312-006-0000 16-12-312-006-0000 16-13-3103-006-0000 16-13-3103-006-0000 16-13-3103-006-0000 16-13-3103-006-0000 | 2565 W MADISON ST 854 N RIDGEWAY AVE 3035 W LAKE ST 1024 N RIDGEWAY AVE 2120 W MONROE ST 2662 W MONROE ST 2921 W MADISON ST 2915 W MADISON ST 2624 W MONROE ST 2624 W MONROE ST 2622 W MONROE ST 2622 W MONROE ST 2843 W LAKE ST 2857 W MADISON ST 2624 W MONROE ST 2843 W LAKE ST 2957 W MADISON ST 2645 W WILCOX ST 24 N CAMPBELL AVE 2645 W WILCOX ST 214 N ALBANY AVE 2739 W GLADYS AVE 2936 W MADISON ST | Owned by City | C2-2 C1-2 RM-5 M1-2 RS-3 PD 575 RM-5 C1-2 C1-2 RM-5 C1-2 C1-2 C1-2 C1-2 C1-2 M1-1 M1-2 RT-4 RT-4 | 27 NEAR WEST SIDE 27 NEAR WEST SIDE 27 NEAR WEST SIDE 27 NEAR WEST SIDE 27 HUMBOLDT PARK 27 EAST GARRIELD PARK 27 EAST GARRIELD PARK 27 NEAR WEST SIDE 27 EAST GARRIELD PARK 27 EAST GARRIELD PARK 27 EAST GARRIELD PARK 27 EAST GARRIELD PARK 28 EAST GARRIELD PARK 29 EAST GARRIELD PARK 20 EAST GARRIELD PARK 21 EAST GARRIELD PARK 22 EAST GARRIELD PARK 23 EAST GARRIELD PARK 24 EAST GARRIELD PARK 25 EAST GARRIELD PARK 26 EAST GARRIELD PARK 27 EAST GARRIELD PARK 28 EAST GARRIELD PARK 29 EAST GARRIELD PARK 21 EAST GARRIELD PARK 22 EAST GARRIELD PARK 23 EAST GARRIELD PARK 24 EAST GARRIELD PARK 25 EAST GARRIELD PARK 26 EAST GARRIELD PARK 27 EAST GARRIELD PARK 27 EAST GARRIELD PARK 28 EAST GARRIELD PARK 29 EAST GARRIELD PARK 21 EAST GARRIELD PARK 21 EAST GARRIELD PARK 21 EAST GARRIELD PARK 22 EAST GARRIELD PARK 23 EAST GARRIELD PARK 24 EAST GARRIELD PARK 25 EAST GARRIELD PARK 26 EAST GARRIELD PARK 27 EAST GARRIELD PARK 28 EAST GARRIELD PARK 29 EAST GARRIELD PARK 21 EAST GARRIELD PARK 21 EAST GARRIELD PARK 21 EAST GARRIELD PARK 21 EAST GARRIELD PARK 22 EAST GARRIELD PARK 23 EAST GARRIELD PARK 24 EAST GARRIELD PARK 25 EAST GARRIELD PARK 26 EAST GARRIELD PARK 27 EAST GARRIELD PARK 28 EAST GARRIELD PARK 29 EAST GARRIELD PARK 21 EAST GARRIELD PARK | Partially Verified Partially Verified Verified Unverified Verified Unverified Verified Unverified | 10/22/1998 - 1/6/1999 - 1/6/1999 - 1/6/1999 - 1/6/1990 - 1/6/1990 - 1/6/1990 - 1/6/1990 - 1/6/1990 - 1/6/1990 - 1/6/1990 - 1/6/1990 - 1/6/1990 - 1/6/1990 - 1/6/1990 - 1/6/1990 - 1/6/1990 - 1/6/1990 - 1/6/1990 - 1/6/1990 - 1/6/1990 - 1/6/1990 - 1/6/1990 - 1/6/1990 - 1/6/1990 - 1/6/1990 - 1/6/1990 - 1/6/1990 - 1/6/1990 - 1/6/1990 - 1/6/1990 - 1/6/1990 - 1/6/1990 - 1/6/1990 - 1/6/1990 - 1/6/1990 - 1/6/1990 - 1/6/1990 - 1/6/1990 - 1/6/1990 - 1/6/1990 - 1/6/1990 - 1/6/1990 - 1/6/1990 - 1/6/1990 - 1/6/1990 - 1/6/1990 - 1/6/1990 - 1/6/1990 - 1/6/1990 - 1/6/1990 - 1/6/1990 - 1/6/1990 - 1/6/1990 - 1/6/1990 - 1/6/1990 - 1/6/1990 - 1/6/1990 - 1/6/1990 - 1/6/1990 - 1/6/1990 - 1/6/1990 - 1/6/1990 - 1/6/1990 - 1/6/1990 - 1/6/1990 - 1/6/1990 - 1/6/1990 - 1/6/1990 - 1/6/1990 - 1/6/1990 - 1/6/1990 - 1/6/1990 - 1/6/1990 - 1/6/1990 - 1/6/1990 - 1/6/1990 - 1/6/1990 - 1/6/1990 - 1/6/1990 - 1/6/1990 - 1/6/1990 - 1/6/1990 - 1/6/1990 - 1/6/1990 - 1/6/1990 - 1/6/1990 - 1/6/1990 - 1/6/1990 - 1/6/1990 - 1/6/1990 - 1/6/1990 - 1/6/1990 - 1/6/1990 - 1/6/1990 - 1/6/1990 - 1/6/1990 - 1/6/1990 - 1/6/1990 - 1/6/1990 - 1/6/1990 - 1/6/1990 - 1/6/1990 - 1/6/1990 - 1/6/1990 - 1/6/1990 - 1/6/1990 - 1/6/1990 - 1/6/1990 - 1/6/1990 - 1/6/1990 - 1/6/1990 - 1/6/1990 - 1/6/1990 - 1/6/1990 - 1/6/1990 - 1/6/1990 - 1/6/1990 - 1/6/1990 - 1/6/1990 - 1/6/1990 - 1/6/1990 - 1/6/1990 - 1/6/1990 - 1/6/1990 - 1/6/1990 - 1/6/1990 - 1/6/1990 - 1/6/1990 - 1/6/1990 - 1/6/1990 - 1/6/1990 - 1/6/1990 - 1/6/1990 - 1/6/1990 - 1/6/1990 - 1/6/1990 - 1/6/1990 - 1/6/1990 - 1/6/1990 - 1/6/1990 - 1/6/1990 - 1/6/1990 - 1/6/1990 - 1/6/1990 - 1/6/1990 - 1/6/1990 - 1/6/1990 - 1/6/1990 - 1/6/1990 - 1/6/1990 - 1/6/1990 - 1/6/1990 - 1/6/1990 - 1/6/1990 - 1/6/1990 - 1/6/1990 - 1/6/1990 - 1/6/1990 - 1/6/1990 - 1/6/1990 - 1/6/1990 - 1/6/1990 - 1/6/1990 - 1/6/1990 - 1/6/1990 - 1/6/1990 - 1/6/1990 - 1/6/1990 - 1/6/1990 - 1/6/1990 - 1/6/1990 - 1/6/1990 - 1/6/1990 - 1/6/1990 - 1/6/1990 - 1/6/1990 - 1/6/1990 - 1/6/1990 - 1/6/1990 - 1/6/1990 - 1/6/1990 - 1/6/1990 - 1/6/1990 - 1/6/1990 - 1/6/1990 |
| 16-13-202-002-0000 16-02-329-019-0000 16-12-320-006-0000 16-02-313-036-0000 17-18-102-051-0000 16-13-103-011-0000 16-13-103-011-0000 16-13-103-011-0000 16-13-103-011-0000 16-13-201-015-0000 16-13-201-015-0000 16-13-103-014-0000 16-13-103-014-0000 16-13-103-010-0000 16-13-103-046-0000 16-13-103-046-0000 16-13-103-046-0000 16-13-103-040-0000 16-13-23-09-007-0000 16-13-23-000-0000 16-13-23-006-0000 16-13-23-006-0000 16-12-107-012-0000 | 2565 W MADISON ST 854 N RIDGEWAY AVE 3035 W LAKE ST 1024 N RIDGEWAY AVE 2120 W MONROE ST 2662 W MONROE ST 2921 W MADISON ST 2915 W MADISON ST 2915 W MADISON ST 2915 W MADISON ST 2624 W MONROE ST 2909 W MADISON ST 2624 W MONROE ST 2843 W LAKE ST 2957 W MADISON ST 2007 W LAKE ST 24 N CAMPBELL AVE 2645 W WILCOX ST 214 N ALBANY AVE 2739 W GLADYS AVE 2936 W MADISON ST 519 N TROY ST | Owned by City | C2-2 C1-2 RM-5 M1-2 RS-3 PD 575 RM-5 C1-2 C1-2 RM-5 C1-2 C1-2 C1-2 C1-2 C1-2 C1-2 M1-1 RT-4 RT-4 RT-4 C1-2 RT-4 RT-4 RT-4 RT-4 RT-4 RT-4 RT-4 RT-4 | 27 NEAR WEST SIDE 27 NEAR WEST SIDE 27 NEAR WEST SIDE 27 HEAR WEST SIDE 27 HUMBOLDT PARK 27 EAST GARFIELD PARK 27 NEAR WEST SIDE 27 HUMBOLDT PARK 27 NEAR WEST SIDE 27 EAST GARFIELD PARK 28 EAST GARFIELD PARK 29 EAST GARFIELD PARK 21 EAST GARFIELD PARK 22 EAST GARFIELD PARK 23 EAST GARFIELD PARK 24 EAST GARFIELD PARK 25 EAST GARFIELD PARK 26 EAST GARFIELD PARK 27 EAST GARFIELD PARK 28 EAST GARFIELD PARK 29 EAST GARFIELD PARK 21 EAST GARFIELD PARK 21 EAST GARFIELD PARK 21 EAST GARFIELD PARK 21 EAST GARFIELD PARK 22 EAST GARFIELD PARK 23 EAST GARFIELD PARK 24 EAST GARFIELD PARK 25 EAST GARFIELD PARK 26 EAST GARFIELD PARK 27 EAST GARFIELD PARK 28 EAST GARFIELD PARK 29 EAST GARFIELD PARK 21 EAST GARFIELD PARK 22 EAST GARFIELD PARK 23 EAST GARFIELD PARK 24 EAST GARFIELD PARK 25 EAST GARFIELD PARK 26 EAST GARFIELD PARK 27 EAST GARFIELD PARK 27 EAST GARFIELD PARK 27 EAST GARFIELD PARK 27 EAST GARFIELD PARK 28 EAST GARFIELD PARK 29 EAST GARFIELD PARK 21 EAST GARF | Partially Verified Verified Verified Unverified | 10/22/1998 - 1/6/1999 - 1/6/1999 - 1/6/1999 - 1/6/1990 - 1/6/1990 - 1/6/1990 - 1/6/1990 - 1/6/1990 - 1/6/1990 - 1/6/1990 - 1/6/1990 - 1/6/1990 - 1/6/1990 - 1/6/1990 - 1/6/1990 - 1/6/1990 - 1/6/1990 - 1/6/1990 - 1/6/1990 - 1/6/1990 - 1/6/1990 - 1/6/1990 - 1/6/1990 - 1/6/1990 - 1/6/1990 - 1/6/1990 - 1/6/1990 - 1/6/1990 - 1/6/1990 - 1/6/1990 - 1/6/1990 - 1/6/1990 - 1/6/1990 - 1/6/1990 - 1/6/1990 - 1/6/1990 - 1/6/1990 - 1/6/1990 - 1/6/1990 - 1/6/1990 - 1/6/1990 - 1/6/1990 - 1/6/1990 - 1/6/1990 - 1/6/1990 - 1/6/1990 - 1/6/1990 - 1/6/1990 - 1/6/1990 - 1/6/1990 - 1/6/1990 - 1/6/1990 - 1/6/1990 - 1/6/1990 - 1/6/1990 - 1/6/1990 - 1/6/1990 - 1/6/1990 - 1/6/1990 - 1/6/1990 - 1/6/1990 - 1/6/1990 - 1/6/1990 - 1/6/1990 - 1/6/1990 - 1/6/1990 - 1/6/1990 - 1/6/1990 - 1/6/1990 - 1/6/1990 - 1/6/1990 - 1/6/1990 - 1/6/1990 - 1/6/1990 - 1/6/1990 - 1/6/1990 - 1/6/1990 - 1/6/1990 - 1/6/1990 - 1/6/1990 - 1/6/1990 - 1/6/1990 - 1/6/1990 - 1/6/1990 - 1/6/1990 - 1/6/1990 - 1/6/1990 - 1/6/1990 - 1/6/1990 - 1/6/1990 - 1/6/1990 - 1/6/1990 - 1/6/1990 - 1/6/1990 - 1/6/1990 - 1/6/1990 - 1/6/1990 - 1/6/1990 - 1/6/1990 - 1/6/1990 - 1/6/1990 - 1/6/1990 - 1/6/1990 - 1/6/1990 - 1/6/1990 - 1/6/1990 - 1/6/1990 - 1/6/1990 - 1/6/1990 - 1/6/1990 - 1/6/1990 - 1/6/1990 - 1/6/1990 - 1/6/1990 - 1/6/1990 - 1/6/1990 - 1/6/1990 - 1/6/1990 - 1/6/1990 - 1/6/1990 - 1/6/1990 - 1/6/1990 - 1/6/1990 - 1/6/1990 - 1/6/1990 - 1/6/1990 - 1/6/1990 - 1/6/1990 - 1/6/1990 - 1/6/1990 - 1/6/1990 - 1/6/1990 - 1/6/1990 - 1/6/1990 - 1/6/1990 - 1/6/1990 - 1/6/1990 - 1/6/1990 - 1/6/1990 - 1/6/1990 - 1/6/1990 - 1/6/1990 - 1/6/1990 - 1/6/1990 - 1/6/1990 - 1/6/1990 - 1/6/1990 - 1/6/1990 - 1/6/1990 - 1/6/1990 - 1/6/1990 - 1/6/1990 - 1/6/1990 - 1/6/1990 - 1/6/1990 - 1/6/1990 - 1/6/1990 - 1/6/1990 - 1/6/1990 - 1/6/1990 - 1/6/1990 - 1/6/1990 - 1/6/1990 - 1/6/1990 - 1/6/1990 - 1/6/1990 - 1/6/1990 - 1/6/1990 - 1/6/1990 - 1/6/1990 - 1/6/1990 - 1/6/1990 - 1/6/1990 - 1/6/1990 - 1/6/1990 - 1/6/1990 - 1/6/1990 - 1/6/1990 - 1/6/1990 - 1/6/1990 - 1/6/1990 - 1/6/1990 - 1/6/1990 - 1/6/1990 - 1/6/1990 |
| 16-13-202-002-0000 16-02-329-019-0000 16-02-313-036-0000 17-18-102-051-0000 16-13-103-011-0000 16-13-103-011-0000 16-13-103-011-0000 16-13-103-012-0000 16-13-103-014-0000 16-13-201-015-0000 16-13-201-016-0000 16-13-105-001-0000 16-13-105-001-0000 16-13-105-001-0000 16-13-105-001-0000 16-13-105-001-0000 16-12-320-00000 16-12-320-00000 16-12-330-034-0000 16-12-330-034-0000 16-12-113-019-0000 16-11-113-019-0000 | 2565 W MADISON ST 854 N RIDGEWAY AVE 3035 W LAKE ST 1024 N RIDGEWAY AVE 2120 W MONROE ST 2662 W MONROE ST 2951 W MADISON ST 2915 W MADISON ST 2915 W MADISON ST 29624 W MONROE ST 2999 W MADISON ST 2622 W MONROE ST 2999 W MADISON ST 2622 W MONROE ST 2843 W LAKE ST 2957 W MADISON ST 2007 W LAKE ST 24 N CAMPBELL AVE 2645 W WILCOX ST 214 N ALBANY AVE 2739 W GLADYS AVE 2936 W MADISON ST 199 N TROY ST 191 N TROY ST 1627 N AVERS AVE | Owned by City | C2-2 C1-2 RM-5 M1-2 RS-3 PD 575 RM-5 C1-2 C1-2 RM-5 C1-2 C1-2 C1-2 C1-2 C1-2 C1-2 C1-2 C1-2 | 27 NEAR WEST SIDE 27 NEAR WEST SIDE 27 NEAR WEST SIDE 27 HUMBOLDT PARK 27 EAST GARFIELD PARK 27 HUMBOLDT PARK 27 NEAR WEST SIDE 28 FAST GARFIELD PARK 27 NEAR WEST SIDE 28 FAST GARFIELD PARK 27 EAST GARFIELD PARK 28 FAST GARFIELD PARK 29 FAST GARFIELD PARK 21 EAST GARFIELD PARK 22 FAST GARFIELD PARK 23 FAST GARFIELD PARK 24 FAST GARFIELD PARK 25 FAST GARFIELD PARK 26 FAST GARFIELD PARK 27 EAST GARFIELD PARK 27 EAST GARFIELD PARK 28 FAST GARFIELD PARK 28 FAST GARFIELD PARK 29 FAST GARFIELD PARK 21 FAST GARFIELD PARK 21 FAST GARFIELD PARK 22 FAST GARFIELD PARK 23 FAST GARFIELD PARK 24 FAST GARFIELD PARK 26 FAST GARFIELD PARK 27 FAST GARFIELD PARK 28 FAST GARFIELD PARK 29 FAST GARFIELD PARK 21 HUMBOLDT PARK 21 HUMBOLDT PARK 21 HUMBOLDT PARK | Partially Verified Verified Verified Verified Unverified Verified Unverified Verified Unverified | 10/22/1998 - 1/6/1999 - 1/6/1999 - 1/6/1999 - 1/6/1990 - 1/6/1990 - 1/6/1990 - 1/6/1990 - 1/6/1990 - 1/6/1990 - 1/6/1990 - 1/6/1990 - 1/6/1990 - 1/6/1990 - 1/6/1990 - 1/6/1990 - 1/6/1990 - 1/6/1990 - 1/6/1990 - 1/6/1990 - 1/6/1990 - 1/6/1990 - 1/6/1990 - 1/6/1990 - 1/6/1990 - 1/6/1990 - 1/6/1990 - 1/6/1990 - 1/6/1990 - 1/6/1990 - 1/6/1990 - 1/6/1990 - 1/6/1990 - 1/6/1990 - 1/6/1990 - 1/6/1990 - 1/6/1990 - 1/6/1990 - 1/6/1990 - 1/6/1990 - 1/6/1990 - 1/6/1990 - 1/6/1990 - 1/6/1990 - 1/6/1990 - 1/6/1990 - 1/6/1990 - 1/6/1990 - 1/6/1990 - 1/6/1990 - 1/6/1990 - 1/6/1990 - 1/6/1990 - 1/6/1990 - 1/6/1990 - 1/6/1990 - 1/6/1990 - 1/6/1990 - 1/6/1990 - 1/6/1990 - 1/6/1990 - 1/6/1990 - 1/6/1990 - 1/6/1990 - 1/6/1990 - 1/6/1990 - 1/6/1990 - 1/6/1990 - 1/6/1990 - 1/6/1990 - 1/6/1990 - 1/6/1990 - 1/6/1990 - 1/6/1990 - 1/6/1990 - 1/6/1990 - 1/6/1990 - 1/6/1990 - 1/6/1990 - 1/6/1990 - 1/6/1990 - 1/6/1990 - 1/6/1990 - 1/6/1990 - 1/6/1990 - 1/6/1990 - 1/6/1990 - 1/6/1990 - 1/6/1990 - 1/6/1990 - 1/6/1990 - 1/6/1990 - 1/6/1990 - 1/6/1990 - 1/6/1990 - 1/6/1990 - 1/6/1990 - 1/6/1990 - 1/6/1990 - 1/6/1990 - 1/6/1990 - 1/6/1990 - 1/6/1990 - 1/6/1990 - 1/6/1990 - 1/6/1990 - 1/6/1990 - 1/6/1990 - 1/6/1990 - 1/6/1990 - 1/6/1990 - 1/6/1990 - 1/6/1990 - 1/6/1990 - 1/6/1990 - 1/6/1990 - 1/6/1990 - 1/6/1990 - 1/6/1990 - 1/6/1990 - 1/6/1990 - 1/6/1990 - 1/6/1990 - 1/6/1990 - 1/6/1990 - 1/6/1990 - 1/6/1990 - 1/6/1990 - 1/6/1990 - 1/6/1990 - 1/6/1990 - 1/6/1990 - 1/6/1990 - 1/6/1990 - 1/6/1990 - 1/6/1990 - 1/6/1990 - 1/6/1990 - 1/6/1990 - 1/6/1990 - 1/6/1990 - 1/6/1990 - 1/6/1990 - 1/6/1990 - 1/6/1990 - 1/6/1990 - 1/6/1990 - 1/6/1990 - 1/6/1990 - 1/6/1990 - 1/6/1990 - 1/6/1990 - 1/6/1990 - 1/6/1990 - 1/6/1990 - 1/6/1990 - 1/6/1990 - 1/6/1990 - 1/6/1990 - 1/6/1990 - 1/6/1990 - 1/6/1990 - 1/6/1990 - 1/6/1990 - 1/6/1990 - 1/6/1990 - 1/6/1990 - 1/6/1990 - 1/6/1990 - 1/6/1990 - 1/6/1990 - 1/6/1990 - 1/6/1990 - 1/6/1990 - 1/6/1990 - 1/6/1990 - 1/6/1990 - 1/6/1990 - 1/6/1990 - 1/6/1990 - 1/6/1990 - 1/6/1990 - 1/6/1990 - 1/6/1990 - 1/6/1990 - 1/6/1990 |
| 16-13-202-002-0000 16-02-329-019-0000 16-02-329-019-0000 16-02-313-036-0000 17-18-102-051-0000 16-13-103-011-0000 16-13-103-011-0000 16-13-103-012-0000 16-13-103-014-0000 16-13-103-014-0000 16-13-103-046-0000 16-13-103-046-0000 16-13-103-046-0000 16-13-103-046-0000 16-13-103-046-0000 16-13-103-046-0000 16-13-103-046-0000 16-13-103-046-0000 16-13-103-046-0000 16-13-103-046-0000 16-13-103-046-0000 16-13-103-046-0000 16-13-103-046-0000 16-13-103-046-0000 16-11-113-019-0000 16-11-113-019-0000 16-11-113-019-0000 | 2565 W MADISON ST 854 N RIDGEWAY AVE 3035 W LAKE ST 1024 N RIDGEWAY AVE 2120 W MONROE ST 2662 W MONROE ST 2921 W MADISON ST 2921 W MADISON ST 2624 W MONROE ST 2624 W MONROE ST 2629 W MADISON ST 2622 W MONROE ST 2843 W LAKE ST 2957 W MADISON ST 2622 W MONROE ST 2057 W MADISON ST 2007 W LAKE ST 24 N CAMPBELL AVE 24 N CAMPBELL AVE 24 N CAMPBELL AVE 24 N ALBANY AVE 2739 W GLADYS AVE 2936 W MADISON ST 519 N TROY ST 527 N AVERS AVE 2551 W LAKE ST | Owned by City | C2-2 C1-2 RM-5 M1-2 RS-3 PD 575 RM-5 C1-2 C1-2 RM-5 C1-2 C1-2 C1-2 C1-2 C1-2 M1-1 M1-2 RT-4 RT-4 RT-4 RT-4 RT-4 RT-4 RT-4 RT-4 | 27 NEAR WEST SIDE 27 NEAR WEST SIDE 27 NEAR WEST SIDE 27 NEAR WEST SIDE 27 HUMBOLDT PARK 27 EAST GARRIELD PARK 27 HUMBOLDT PARK 27 NEAR WEST SIDE 27 EAST GARRIELD PARK 27 EAST GARRIELD PARK 27 EAST GARRIELD PARK 27 EAST GARRIELD PARK 28 EAST GARRIELD PARK 29 EAST GARRIELD PARK 20 EAST GARRIELD PARK 21 EAST GARRIELD PARK 22 EAST GARRIELD PARK 23 EAST GARRIELD PARK 24 EAST GARRIELD PARK 26 EAST GARRIELD PARK 27 EAST GARRIELD PARK 28 EAST GARRIELD PARK 29 NEAR WEST SIDE 21 EAST GARRIELD PARK 27 EAST GARRIELD PARK 28 EAST GARRIELD PARK 29 EAST GARRIELD PARK 21 EAST GARRIELD PARK 21 EAST GARRIELD PARK 22 EAST GARRIELD PARK 23 EAST GARRIELD PARK 24 EAST GARRIELD PARK 26 EAST GARRIELD PARK 27 HUMBOLDT PARK 28 HUMBOLDT PARK 27 HUMBOLDT PARK 28 HUMBOLDT PARK 27 NEAR WEST SIDE | Partially Verified Partially Verified Verified Unverified Verified Unverified Verified Unverified | 10/22/1998 - 1/6/1999 - 1/6/1999 - 1/6/1999 - 1/6/1990 - 1/6/1990 - 1/6/1990 - 1/6/1990 - 1/6/1990 - 1/6/1990 - 1/6/1990 - 1/6/1990 - 1/6/1990 - 1/6/1990 - 1/6/1990 - 1/6/1990 - 1/6/1990 - 1/6/1990 - 1/6/1990 - 1/6/1990 - 1/6/1990 - 1/6/1990 - 1/6/1990 - 1/6/1990 - 1/6/1990 - 1/6/1990 - 1/6/1990 - 1/6/1990 - 1/6/1990 - 1/6/1990 - 1/6/1990 - 1/6/1990 - 1/6/1990 - 1/6/1990 - 1/6/1990 - 1/6/1990 - 1/6/1990 - 1/6/1990 - 1/6/1990 - 1/6/1990 - 1/6/1990 - 1/6/1990 - 1/6/1990 - 1/6/1990 - 1/6/1990 - 1/6/1990 - 1/6/1990 - 1/6/1990 - 1/6/1990 - 1/6/1990 - 1/6/1990 - 1/6/1990 - 1/6/1990 - 1/6/1990 - 1/6/1990 - 1/6/1990 - 1/6/1990 - 1/6/1990 - 1/6/1990 - 1/6/1990 - 1/6/1990 - 1/6/1990 - 1/6/1990 - 1/6/1990 - 1/6/1990 - 1/6/1990 - 1/6/1990 - 1/6/1990 - 1/6/1990 - 1/6/1990 - 1/6/1990 - 1/6/1990 - 1/6/1990 - 1/6/1990 - 1/6/1990 - 1/6/1990 - 1/6/1990 - 1/6/1990 - 1/6/1990 - 1/6/1990 - 1/6/1990 - 1/6/1990 - 1/6/1990 - 1/6/1990 - 1/6/1990 - 1/6/1990 - 1/6/1990 - 1/6/1990 - 1/6/1990 - 1/6/1990 - 1/6/1990 - 1/6/1990 - 1/6/1990 - 1/6/1990 - 1/6/1990 - 1/6/1990 - 1/6/1990 - 1/6/1990 - 1/6/1990 - 1/6/1990 - 1/6/1990 - 1/6/1990 - 1/6/1990 - 1/6/1990 - 1/6/1990 - 1/6/1990 - 1/6/1990 - 1/6/1990 - 1/6/1990 - 1/6/1990 - 1/6/1990 - 1/6/1990 - 1/6/1990 - 1/6/1990 - 1/6/1990 - 1/6/1990 - 1/6/1990 - 1/6/1990 - 1/6/1990 - 1/6/1990 - 1/6/1990 - 1/6/1990 - 1/6/1990 - 1/6/1990 - 1/6/1990 - 1/6/1990 - 1/6/1990 - 1/6/1990 - 1/6/1990 - 1/6/1990 - 1/6/1990 - 1/6/1990 - 1/6/1990 - 1/6/1990 - 1/6/1990 - 1/6/1990 - 1/6/1990 - 1/6/1990 - 1/6/1990 - 1/6/1990 - 1/6/1990 - 1/6/1990 - 1/6/1990 - 1/6/1990 - 1/6/1990 - 1/6/1990 - 1/6/1990 - 1/6/1990 - 1/6/1990 - 1/6/1990 - 1/6/1990 - 1/6/1990 - 1/6/1990 - 1/6/1990 - 1/6/1990 - 1/6/1990 - 1/6/1990 - 1/6/1990 - 1/6/1990 - 1/6/1990 - 1/6/1990 - 1/6/1990 - 1/6/1990 - 1/6/1990 - 1/6/1990 - 1/6/1990 - 1/6/1990 - 1/6/1990 - 1/6/1990 - 1/6/1990 - 1/6/1990 - 1/6/1990 - 1/6/1990 - 1/6/1990 - 1/6/1990 - 1/6/1990 - 1/6/1990 - 1/6/1990 - 1/6/1990 - 1/6/1990 - 1/6/1990 - 1/6/1990 - 1/6/1990 - 1/6/1990 - 1/6/1990 - 1/6/1990 |
| 16-13-202-002-0000 16-02-329-019-0000 16-02-329-019-0000 16-02-313-036-0000 17-18-102-051-0000 16-13-201-008-0000 16-13-103-011-0000 16-13-103-011-0000 16-13-103-011-0000 16-13-201-015-0000 16-13-201-015-0000 16-13-201-016-0000 16-13-103-001-0000 16-13-105-001-0000 16-13-105-001-0000 16-13-105-001-0000 16-13-232-006-0000 16-13-232-006-0000 16-13-230-034-0000 16-11-113-019-0000 16-11-113-019-0000 16-11-113-019-0000 16-11-113-019-0000 16-11-113-019-0000 16-11-113-019-0000 16-11-113-019-0000 16-11-113-019-0000 16-11-113-019-0000 16-11-113-019-0000 16-11-113-019-0000 16-11-113-019-0000 16-11-113-019-0000 17-07-328-045-0000 | 2565 W MADISON ST 854 N RIDGEWAY AVE 3035 W LAKE ST 1024 N RIDGEWAY AVE 2120 W MONROE ST 2662 W MONROE ST 2921 W MADISON ST 2915 W MADISON ST 2915 W MADISON ST 29162 W MONROE ST 2909 W MADISON ST 2624 W MONROE ST 2843 W LAKE ST 2957 W MADISON ST 2627 W MONROE ST 2843 W LAKE ST 2957 W MADISON ST 2855 W MADISON ST 24 N CAMPBELL AVE 24 N CAMPBELL AVE 2645 W WILCOX ST 214 N ALBANY AVE 2739 W GLADYS AVE 2936 W MADISON ST 1519 N TROY ST 627 N AVERS AVE 2551 W LAKE ST 22551 W LAKE ST | Owned by City | C2-2 C1-2 RM-5 M1-2 RS-3 PD 575 RM-5 C1-2 C1-2 RM-5 C1-2 C1-2 C1-2 C1-2 C1-2 M1-1 RT-4 RT-4 C1-2 RT-4 RT-4 RT-4 C1-2 RS-3 RS-3 RS-3 RS-3 RS-3 RS-3 RS-3 RS-3 | 27 NEAR WEST SIDE 27 NEAR WEST SIDE 27 NEAR WEST SIDE 27 HEAR WEST SIDE 28 FAST GARFIELD PARK 27 NEAR WEST SIDE 27 EAST GARFIELD PARK 27 EAST GARFIELD PARK 28 FAST GARFIELD PARK 29 EAST GARFIELD PARK 20 EAST GARFIELD PARK 21 EAST GARFIELD PARK 22 EAST GARFIELD PARK 23 EAST GARFIELD PARK 24 EAST GARFIELD PARK 25 EAST GARFIELD PARK 26 EAST GARFIELD PARK 27 EAST GARFIELD PARK 28 EAST GARFIELD PARK 29 EAST GARFIELD PARK 21 EAST GARFIELD PARK 21 EAST GARFIELD PARK 22 EAST GARFIELD PARK 23 EAST GARFIELD PARK 24 EAST GARFIELD PARK 25 EAST GARFIELD PARK 26 EAST GARFIELD PARK 27 HUMBOLDT PARK 27 HUMBOLDT PARK 27 NEAR WEST SIDE 27 NEAR WEST SIDE 27 NEAR WEST SIDE 27 NEAR WEST SIDE | Partially Verified Verified Verified Unverified | 10/22/1998 - 1/6/1999 - 1/6/1999 - 1/6/1999 - 1/6/1990 - 1/6/1990 - 1/6/1990 - 1/6/1990 - 1/6/1990 - 1/6/1990 - 1/6/1990 - 1/6/1990 - 1/6/1990 - 1/6/1990 - 1/6/1990 - 1/6/1990 - 1/6/1990 - 1/6/1990 - 1/6/1990 - 1/6/1990 - 1/6/1990 - 1/6/1990 - 1/6/1990 - 1/6/1990 - 1/6/1990 - 1/6/1990 - 1/6/1990 - 1/6/1990 - 1/6/1990 - 1/6/1990 - 1/6/1990 - 1/6/1990 - 1/6/1990 - 1/6/1990 - 1/6/1990 - 1/6/1990 - 1/6/1990 - 1/6/1990 - 1/6/1990 - 1/6/1990 - 1/6/1990 - 1/6/1990 - 1/6/1990 - 1/6/1990 - 1/6/1990 - 1/6/1990 - 1/6/1990 - 1/6/1990 - 1/6/1990 - 1/6/1990 - 1/6/1990 - 1/6/1990 - 1/6/1990 - 1/6/1990 - 1/6/1990 - 1/6/1990 - 1/6/1990 - 1/6/1990 - 1/6/1990 - 1/6/1990 - 1/6/1990 - 1/6/1990 - 1/6/1990 - 1/6/1990 - 1/6/1990 - 1/6/1990 - 1/6/1990 - 1/6/1990 - 1/6/1990 - 1/6/1990 - 1/6/1990 - 1/6/1990 - 1/6/1990 - 1/6/1990 - 1/6/1990 - 1/6/1990 - 1/6/1990 - 1/6/1990 - 1/6/1990 - 1/6/1990 - 1/6/1990 - 1/6/1990 - 1/6/1990 - 1/6/1990 - 1/6/1990 - 1/6/1990 - 1/6/1990 - 1/6/1990 - 1/6/1990 - 1/6/1990 - 1/6/1990 - 1/6/1990 - 1/6/1990 - 1/6/1990 - 1/6/1990 - 1/6/1990 - 1/6/1990 - 1/6/1990 - 1/6/1990 - 1/6/1990 - 1/6/1990 - 1/6/1990 - 1/6/1990 - 1/6/1990 - 1/6/1990 - 1/6/1990 - 1/6/1990 - 1/6/1990 - 1/6/1990 - 1/6/1990 - 1/6/1990 - 1/6/1990 - 1/6/1990 - 1/6/1990 - 1/6/1990 - 1/6/1990 - 1/6/1990 - 1/6/1990 - 1/6/1990 - 1/6/1990 - 1/6/1990 - 1/6/1990 - 1/6/1990 - 1/6/1990 - 1/6/1990 - 1/6/1990 - 1/6/1990 - 1/6/1990 - 1/6/1990 - 1/6/1990 - 1/6/1990 - 1/6/1990 - 1/6/1990 - 1/6/1990 - 1/6/1990 - 1/6/1990 - 1/6/1990 - 1/6/1990 - 1/6/1990 - 1/6/1990 - 1/6/1990 - 1/6/1990 - 1/6/1990 - 1/6/1990 - 1/6/1990 - 1/6/1990 - 1/6/1990 - 1/6/1990 - 1/6/1990 - 1/6/1990 - 1/6/1990 - 1/6/1990 - 1/6/1990 - 1/6/1990 - 1/6/1990 - 1/6/1990 - 1/6/1990 - 1/6/1990 - 1/6/1990 - 1/6/1990 - 1/6/1990 - 1/6/1990 - 1/6/1990 - 1/6/1990 - 1/6/1990 - 1/6/1990 - 1/6/1990 - 1/6/1990 - 1/6/1990 - 1/6/1990 - 1/6/1990 - 1/6/1990 - 1/6/1990 - 1/6/1990 - 1/6/1990 - 1/6/1990 - 1/6/1990 - 1/6/1990 - 1/6/1990 - 1/6/1990 - 1/6/1990 - 1/6/1990 - 1/6/1990 - 1/6/1990 - 1/6/1990 - 1/6/1990 |
| 16-13-202-002-0000 16-02-329-019-0000 16-02-329-019-0000 16-02-313-036-0000 17-18-102-051-0000 16-13-103-011-0000 16-13-103-011-0000 16-13-103-012-0000 16-13-103-012-0000 16-13-201-015-0000 16-13-201-016-0000 16-13-201-016-0000 16-13-105-001-0000 16-13-105-001-0000 16-13-105-001-0000 16-13-105-001-0000 16-12-320-00000 16-13-209-007-0000 16-12-330-034-0000 16-12-330-034-0000 16-12-416-009-0000 16-12-416-009-0000 16-12-416-009-0000 16-17-97-328-045-0000 16-13-209-038-0000 | 2565 W MADISON ST 854 N RIDGEWAY AVE 3035 W LAKE ST 1024 N RIDGEWAY AVE 2120 W MONROE ST 2662 W MONROE ST 2951 W MADISON ST 2915 W MADISON ST 2915 W MADISON ST 29624 W MONROE ST 2999 W MADISON ST 2622 W MONROE ST 2893 W LAKE ST 2957 W MADISON ST 2057 W MADISON ST 2057 W MADISON ST 2007 W LAKE ST 24 N CAMPBELL AVE 2645 W WILCOX ST 214 N ALBANY AVE 2739 W GLADYS AVE 2936 W MADISON ST 199 N TROY ST 627 N AVERS AVE 2551 W LAKE ST 2339 W WARREN BLVD 2668 W ADAMS ST | Owned by City | C2-2 C1-2 RM-5 M1-2 RS-3 PD 575 RM-5 C1-2 C1-2 C1-2 C1-2 C1-2 C1-2 C1-2 C1-2 | 27 NEAR WEST SIDE 27 NEAR WEST SIDE 27 NEAR WEST SIDE 27 NEAR WEST SIDE 27 HUMBOLDT PARK 27 EAST GARFIELD PARK 27 NEAR WEST SIDE 28 HUMBOLDT PARK 27 NEAR WEST SIDE 28 EAST GARFIELD PARK 27 EAST GARFIELD PARK 27 EAST GARFIELD PARK 27 EAST GARFIELD PARK 27 EAST GARFIELD PARK 28 EAST GARFIELD PARK 29 EAST GARFIELD PARK 20 EAST GARFIELD PARK 21 EAST GARFIELD PARK 22 EAST GARFIELD PARK 23 EAST GARFIELD PARK 24 EAST GARFIELD PARK 25 EAST GARFIELD PARK 26 EAST GARFIELD PARK 27 EAST GARFIELD PARK 28 EAST GARFIELD PARK 27 EAST GARFIELD PARK 28 EAST GARFIELD PARK 27 EAST GARFIELD PARK 27 EAST GARFIELD PARK 27 HUMBOLDT PARK 27 HUMBOLDT PARK 27 HUMBOLDT PARK 27 NEAR WEST SIDE 28 NEAR WEST SIDE | Partially Verified Verified Verified Unverified | 10/22/1998 - 1/6/1999 - 1/6/1999 - 1/6/1999 - 1/6/1990 - 1/6/1990 - 1/6/1990 - 1/6/1990 - 1/6/1990 - 1/6/1990 - 1/6/1990 - 1/6/1990 - 1/6/1990 - 1/6/1990 - 1/6/1990 - 1/6/1990 - 1/6/1990 - 1/6/1990 - 1/6/1990 - 1/6/1990 - 1/6/1990 - 1/6/1990 - 1/6/1990 - 1/6/1990 - 1/6/1990 - 1/6/1990 - 1/6/1990 - 1/6/1990 - 1/6/1990 - 1/6/1990 - 1/6/1990 - 1/6/1990 - 1/6/1990 - 1/6/1990 - 1/6/1990 - 1/6/1990 - 1/6/1990 - 1/6/1990 - 1/6/1990 - 1/6/1990 - 1/6/1990 - 1/6/1990 - 1/6/1990 - 1/6/1990 - 1/6/1990 - 1/6/1990 - 1/6/1990 - 1/6/1990 - 1/6/1990 - 1/6/1990 - 1/6/1990 - 1/6/1990 - 1/6/1990 - 1/6/1990 - 1/6/1990 - 1/6/1990 - 1/6/1990 - 1/6/1990 - 1/6/1990 - 1/6/1990 - 1/6/1990 - 1/6/1990 - 1/6/1990 - 1/6/1990 - 1/6/1990 - 1/6/1990 - 1/6/1990 - 1/6/1990 - 1/6/1990 - 1/6/1990 - 1/6/1990 - 1/6/1990 - 1/6/1990 - 1/6/1990 - 1/6/1990 - 1/6/1990 - 1/6/1990 - 1/6/1990 - 1/6/1990 - 1/6/1990 - 1/6/1990 - 1/6/1990 - 1/6/1990 - 1/6/1990 - 1/6/1990 - 1/6/1990 - 1/6/1990 - 1/6/1990 - 1/6/1990 - 1/6/1990 - 1/6/1990 - 1/6/1990 - 1/6/1990 - 1/6/1990 - 1/6/1990 - 1/6/1990 - 1/6/1990 - 1/6/1990 - 1/6/1990 - 1/6/1990 - 1/6/1990 - 1/6/1990 - 1/6/1990 - 1/6/1990 - 1/6/1990 - 1/6/1990 - 1/6/1990 - 1/6/1990 - 1/6/1990 - 1/6/1990 - 1/6/1990 - 1/6/1990 - 1/6/1990 - 1/6/1990 - 1/6/1990 - 1/6/1990 - 1/6/1990 - 1/6/1990 - 1/6/1990 - 1/6/1990 - 1/6/1990 - 1/6/1990 - 1/6/1990 - 1/6/1990 - 1/6/1990 - 1/6/1990 - 1/6/1990 - 1/6/1990 - 1/6/1990 - 1/6/1990 - 1/6/1990 - 1/6/1990 - 1/6/1990 - 1/6/1990 - 1/6/1990 - 1/6/1990 - 1/6/1990 - 1/6/1990 - 1/6/1990 - 1/6/1990 - 1/6/1990 - 1/6/1990 - 1/6/1990 - 1/6/1990 - 1/6/1990 - 1/6/1990 - 1/6/1990 - 1/6/1990 - 1/6/1990 - 1/6/1990 - 1/6/1990 - 1/6/1990 - 1/6/1990 - 1/6/1990 - 1/6/1990 - 1/6/1990 - 1/6/1990 - 1/6/1990 - 1/6/1990 - 1/6/1990 - 1/6/1990 - 1/6/1990 - 1/6/1990 - 1/6/1990 - 1/6/1990 - 1/6/1990 - 1/6/1990 - 1/6/1990 - 1/6/1990 - 1/6/1990 - 1/6/1990 - 1/6/1990 - 1/6/1990 - 1/6/1990 - 1/6/1990 - 1/6/1990 - 1/6/1990 - 1/6/1990 - 1/6/1990 - 1/6/1990 - 1/6/1990 - 1/6/1990 - 1/6/1990 - 1/6/1990 - 1/6/1990 - 1/6/1990 |
| 16-13-202-002-0000 16-02-329-019-0000 16-02-329-019-0000 16-02-313-036-0000 17-18-102-051-0000 16-13-103-011-0000 16-13-103-011-0000 16-13-103-011-0000 16-13-103-011-0000 16-13-103-011-0000 16-13-103-014-0000 16-13-103-014-0000 16-13-103-046-0000 16-13-103-046-0000 16-13-103-046-0000 16-13-103-046-0000 16-13-103-046-0000 16-13-103-046-0000 16-13-103-046-0000 16-13-103-046-0000 16-13-103-046-0000 16-13-103-046-0000 16-13-103-046-0000 16-13-234-046-0000 16-13-103-046-0000 16-13-103-046-0000 16-13-103-046-0000 16-13-103-046-0000 16-13-103-046-0000 16-13-103-046-0000 16-13-103-046-0000 16-13-103-046-0000 16-13-103-046-0000 16-13-103-046-0000 16-13-103-046-0000 16-13-103-046-0000 16-13-103-046-00000 16-13-103-046-0000 16-13-103-046-0000 16-13-103-046-0000 16-13-103-046-0000 16-13-103-046-0000 16-13-103-046-0000 | 2565 W MADISON ST 854 N RIDGEWAY AVE 3035 W LAKE ST 1024 N RIDGEWAY AVE 2120 W MONROE ST 2662 W MONROE ST 2921 W MADISON ST 2921 W MADISON ST 2624 W MONROE ST 2624 W MONROE ST 2628 W MONROE ST 2629 W MONROE ST 2622 W MONROE ST 2622 W MONROE ST 2622 W MADISON ST 2622 W MADISON ST 2622 W MADISON ST 2622 W MADISON ST 243 W LAKE ST 2957 W MADISON ST 2007 W LAKE ST 24 N CAMPBELL AVE 245 W WILCOX ST 214 N ALBANY AVE 2739 W GLADYS AVE 2936 W MADISON ST 519 N TROY ST 627 N AVERS AVE 2551 W LAKE ST 2339 W WARREN BLVD 2608 W ADAMS ST 2527 W LAKE ST | Owned by City | C2-2 C1-2 RM-5 M1-2 RS-3 PD 575 RM-5 C1-2 RM-5 C1-2 RM-5 C1-2 C1-2 C1-2 C1-2 C1-2 M1-1 M1-2 RT-4 RT-4 RT-4 RT-4 PD 843 PMD 4 | 27 NEAR WEST SIDE 27 NEAR WEST SIDE 27 NEAR WEST SIDE 27 NEAR WEST SIDE 27 HUMBOLDT PARK 27 EAST GARRIELD PARK 27 EAST GARRIELD PARK 27 NEAR WEST SIDE 27 EAST GARRIELD PARK 27 EAST GARRIELD PARK 28 EAST GARRIELD PARK 29 EAST GARRIELD PARK 20 EAST GARRIELD PARK 20 EAST GARRIELD PARK 21 EAST GARRIELD PARK 22 EAST GARRIELD PARK 23 EAST GARRIELD PARK 24 EAST GARRIELD PARK 26 EAST GARRIELD PARK 27 EAST GARRIELD PARK 28 EAST GARRIELD PARK 29 EAST GARRIELD PARK 21 EAST GARRIELD PARK 22 EAST GARRIELD PARK 23 EAST GARRIELD PARK 24 EAST GARRIELD PARK 25 EAST GARRIELD PARK 26 EAST GARRIELD PARK 27 EAST GARRIELD PARK 28 EAST GARRIELD PARK 29 EAST GARRIELD PARK 21 EAST GARRIELD PARK 22 EAST GARRIELD PARK 23 HUMBOLDT PARK 24 HUMBOLDT PARK 25 NEAR WEST SIDE 26 NEAR WEST SIDE 27 NEAR WEST SIDE 27 NEAR WEST SIDE 27 NEAR WEST SIDE | Partially Verified Partially Verified Verified Unverified Unverified Verified Unverified | 10/22/1998 - 1/6/1999 - 1/6/1999 - 1/6/1999 - 1/6/1990 - 1/6/1990 - 1/6/1990 - 1/6/1990 - 1/6/1990 - 1/6/1990 - 1/6/1990 - 1/6/1990 - 1/6/1990 - 1/6/1990 - 1/6/1990 - 1/6/1990 - 1/6/1990 - 1/6/1990 - 1/6/1990 - 1/6/1990 - 1/6/1990 - 1/6/1990 - 1/6/1990 - 1/6/1990 - 1/6/1990 - 1/6/1990 - 1/6/1990 - 1/6/1990 - 1/6/1990 - 1/6/1990 - 1/6/1990 - 1/6/1990 - 1/6/1990 - 1/6/1990 - 1/6/1990 - 1/6/1990 - 1/6/1990 - 1/6/1990 - 1/6/1990 - 1/6/1990 - 1/6/1990 - 1/6/1990 - 1/6/1990 - 1/6/1990 - 1/6/1990 - 1/6/1990 - 1/6/1990 - 1/6/1990 - 1/6/1990 - 1/6/1990 - 1/6/1990 - 1/6/1990 - 1/6/1990 - 1/6/1990 - 1/6/1990 - 1/6/1990 - 1/6/1990 - 1/6/1990 - 1/6/1990 - 1/6/1990 - 1/6/1990 - 1/6/1990 - 1/6/1990 - 1/6/1990 - 1/6/1990 - 1/6/1990 - 1/6/1990 - 1/6/1990 - 1/6/1990 - 1/6/1990 - 1/6/1990 - 1/6/1990 - 1/6/1990 - 1/6/1990 - 1/6/1990 - 1/6/1990 - 1/6/1990 - 1/6/1990 - 1/6/1990 - 1/6/1990 - 1/6/1990 - 1/6/1990 - 1/6/1990 - 1/6/1990 - 1/6/1990 - 1/6/1990 - 1/6/1990 - 1/6/1990 - 1/6/1990 - 1/6/1990 - 1/6/1990 - 1/6/1990 - 1/6/1990 - 1/6/1990 - 1/6/1990 - 1/6/1990 - 1/6/1990 - 1/6/1990 - 1/6/1990 - 1/6/1990 - 1/6/1990 - 1/6/1990 - 1/6/1990 - 1/6/1990 - 1/6/1990 - 1/6/1990 - 1/6/1990 - 1/6/1990 - 1/6/1990 - 1/6/1990 - 1/6/1990 - 1/6/1990 - 1/6/1990 - 1/6/1990 - 1/6/1990 - 1/6/1990 - 1/6/1990 - 1/6/1990 - 1/6/1990 - 1/6/1990 - 1/6/1990 - 1/6/1990 - 1/6/1990 - 1/6/1990 - 1/6/1990 - 1/6/1990 - 1/6/1990 - 1/6/1990 - 1/6/1990 - 1/6/1990 - 1/6/1990 - 1/6/1990 - 1/6/1990 - 1/6/1990 - 1/6/1990 - 1/6/1990 - 1/6/1990 - 1/6/1990 - 1/6/1990 - 1/6/1990 - 1/6/1990 - 1/6/1990 - 1/6/1990 - 1/6/1990 - 1/6/1990 - 1/6/1990 - 1/6/1990 - 1/6/1990 - 1/6/1990 - 1/6/1990 - 1/6/1990 - 1/6/1990 - 1/6/1990 - 1/6/1990 - 1/6/1990 - 1/6/1990 - 1/6/1990 - 1/6/1990 - 1/6/1990 - 1/6/1990 - 1/6/1990 - 1/6/1990 - 1/6/1990 - 1/6/1990 - 1/6/1990 - 1/6/1990 - 1/6/1990 - 1/6/1990 - 1/6/1990 - 1/6/1990 - 1/6/1990 - 1/6/1990 - 1/6/1990 - 1/6/1990 - 1/6/1990 - 1/6/1990 - 1/6/1990 - 1/6/1990 - 1/6/1990 - 1/6/1990 - 1/6/1990 - 1/6/1990 - 1/6/1990 - 1/6/1990 - 1/6/1990 - 1/6/1990 |
| 16-13-202-002-0000 16-02-329-019-0000 16-02-329-019-0000 16-02-313-036-0000 17-18-102-051-0000 16-13-201-008-0000 16-13-103-011-0000 16-13-103-011-0000 16-13-103-011-0000 16-13-201-015-0000 16-13-201-015-0000 16-13-201-016-0000 16-13-103-046-0000 16-13-105-001-0000 16-13-105-001-0000 16-13-105-001-0000 16-13-229-007-0000 16-13-239-006-0000 16-11-113-019-0000 16-12-111-019-0000 16-12-111-019-0000 16-11-113-019-0000 16-11-113-019-0000 16-11-113-019-0000 16-11-113-019-0000 16-11-113-019-0000 16-11-114-101-0000 16-11-115-010000 16-11-114-101-00000 16-11-114-101-00000 16-11-114-101-00000 16-11-114-101-00000 16-11-114-101-00000 16-11-114-101-00000 16-11-114-101-00000 16-11-114-101-00000 16-11-114-101-00000 16-11-114-101-00000 16-11-114-101-00000 16-11-114-101-00000 16-11-114-101-00000 16-11-114-101-00000 | 2565 W MADISON ST 854 N RIDGEWAY AVE 3035 W LAKE ST 1024 N RIDGEWAY AVE 2120 W MONROE ST 2662 W MONROE ST 2921 W MADISON ST 2915 W MADISON ST 2915 W MADISON ST 2909 W MADISON ST 2624 W MONROE ST 2909 W MADISON ST 2622 W MONROE ST 2843 W LAKE ST 2957 W MADISON ST 2622 W MONROE ST 2843 W LAKE ST 2957 W MADISON ST 2855 W MADISON ST 24007 W LAKE ST 24 N CAMPBELL AVE 2645 W WILCOX ST 214 N ALBANY AVE 2739 W GLADYS AVE 2936 W MADISON ST 519 N TROY ST 627 N AVERS AVE 2551 W LAKE ST 2339 W WARREN BLVD 2608 W ADAMS ST 2527 W LAKE ST | Owned by City | C2-2 C1-2 RM-5 M1-2 RS-3 PD 575 RM-5 C1-2 C1-2 RM-5 C1-2 C1-2 C1-2 C1-2 C1-2 C1-2 C1-2 C1-2 | 27 NEAR WEST SIDE 27 NEAR WEST SIDE 27 NEAR WEST SIDE 27 HEAR WEST SIDE 27 HEAR WEST SIDE 27 HEAR WEST SIDE 27 HEAR WEST SIDE 27 EAST GARFIELD PARK 27 NEAR WEST SIDE 27 EAST GARFIELD PARK 28 EAST GARFIELD PARK 29 EAST GARFIELD PARK 20 EAST GARFIELD PARK 21 EAST GARFIELD PARK 22 EAST GARFIELD PARK 23 EAST GARFIELD PARK 24 EAST GARFIELD PARK 25 EAST GARFIELD PARK 26 EAST GARFIELD PARK 27 EAST GARFIELD PARK 27 EAST GARFIELD PARK 28 EAST GARFIELD PARK 29 EAST GARFIELD PARK 21 EAST GARFIELD PARK 21 HUMBOLDT PARK 27 HUMBOLDT PARK 27 NEAR WEST SIDE 27 NEAR WEST SIDE 27 EAST GARFIELD PARK 27 NEAR WEST SIDE 27 EAST GARFIELD PARK 28 NEAR WEST SIDE 27 EAST GARFIELD PARK 27 NEAR WEST SIDE 28 EAST GARFIELD PARK 27 NEAR WEST SIDE 27 EAST GARFIELD PARK 28 NEAR WEST SIDE 27 NEAR WEST SIDE | Partially Verified Verified Verified Unverified | 10/22/1998 - 1/6/1999 - 1/6/1999 - 1/6/1999 - 1/6/1990 - 1/6/1990 - 1/6/1990 - 1/6/1990 - 1/6/1990 - 1/6/1990 - 1/6/1990 - 1/6/1990 - 1/6/1990 - 1/6/1990 - 1/6/1990 - 1/6/1990 - 1/6/1990 - 1/6/1990 - 1/6/1990 - 1/6/1990 - 1/6/1990 - 1/6/1990 - 1/6/1990 - 1/6/1990 - 1/6/1990 - 1/6/1990 - 1/6/1990 - 1/6/1990 - 1/6/1990 - 1/6/1990 - 1/6/1990 - 1/6/1990 - 1/6/1990 - 1/6/1990 - 1/6/1990 - 1/6/1990 - 1/6/1990 - 1/6/1990 - 1/6/1990 - 1/6/1990 - 1/6/1990 - 1/6/1990 - 1/6/1990 - 1/6/1990 - 1/6/1990 - 1/6/1990 - 1/6/1990 - 1/6/1990 - 1/6/1990 - 1/6/1990 - 1/6/1990 - 1/6/1990 - 1/6/1990 - 1/6/1990 - 1/6/1990 - 1/6/1990 - 1/6/1990 - 1/6/1990 - 1/6/1990 - 1/6/1990 - 1/6/1990 - 1/6/1990 - 1/6/1990 - 1/6/1990 - 1/6/1990 - 1/6/1990 - 1/6/1990 - 1/6/1990 - 1/6/1990 - 1/6/1990 - 1/6/1990 - 1/6/1990 - 1/6/1990 - 1/6/1990 - 1/6/1990 - 1/6/1990 - 1/6/1990 - 1/6/1990 - 1/6/1990 - 1/6/1990 - 1/6/1990 - 1/6/1990 - 1/6/1990 - 1/6/1990 - 1/6/1990 - 1/6/1990 - 1/6/1990 - 1/6/1990 - 1/6/1990 - 1/6/1990 - 1/6/1990 - 1/6/1990 - 1/6/1990 - 1/6/1990 - 1/6/1990 - 1/6/1990 - 1/6/1990 - 1/6/1990 - 1/6/1990 - 1/6/1990 - 1/6/1990 - 1/6/1990 - 1/6/1990 - 1/6/1990 - 1/6/1990 - 1/6/1990 - 1/6/1990 - 1/6/1990 - 1/6/1990 - 1/6/1990 - 1/6/1990 - 1/6/1990 - 1/6/1990 - 1/6/1990 - 1/6/1990 - 1/6/1990 - 1/6/1990 - 1/6/1990 - 1/6/1990 - 1/6/1990 - 1/6/1990 - 1/6/1990 - 1/6/1990 - 1/6/1990 - 1/6/1990 - 1/6/1990 - 1/6/1990 - 1/6/1990 - 1/6/1990 - 1/6/1990 - 1/6/1990 - 1/6/1990 - 1/6/1990 - 1/6/1990 - 1/6/1990 - 1/6/1990 - 1/6/1990 - 1/6/1990 - 1/6/1990 - 1/6/1990 - 1/6/1990 - 1/6/1990 - 1/6/1990 - 1/6/1990 - 1/6/1990 - 1/6/1990 - 1/6/1990 - 1/6/1990 - 1/6/1990 - 1/6/1990 - 1/6/1990 - 1/6/1990 - 1/6/1990 - 1/6/1990 - 1/6/1990 - 1/6/1990 - 1/6/1990 - 1/6/1990 - 1/6/1990 - 1/6/1990 - 1/6/1990 - 1/6/1990 - 1/6/1990 - 1/6/1990 - 1/6/1990 - 1/6/1990 - 1/6/1990 - 1/6/1990 - 1/6/1990 - 1/6/1990 - 1/6/1990 - 1/6/1990 - 1/6/1990 - 1/6/1990 - 1/6/1990 - 1/6/1990 - 1/6/1990 - 1/6/1990 - 1/6/1990 - 1/6/1990 - 1/6/1990 - 1/6/1990 - 1/6/1990 - 1/6/1990 - 1/6/1990 - 1/6/1990 |
| 16-13-202-002-0000 16-02-329-019-0000 16-02-313-036-0000 17-18-102-051-0000 16-13-103-011-0000 16-13-103-011-0000 16-13-103-011-0000 16-13-103-012-0000 16-13-103-014-0000 16-13-201-015-0000 16-13-201-016-0000 16-13-201-016-0000 16-13-105-001-0000 16-13-105-001-0000 16-13-105-001-0000 16-13-209-007-0000 16-13-209-007-0000 16-12-320-00000 16-13-230-030-0000 16-12-330-034-0000 16-12-340-0000 16-11-113-019-0000 16-12-416-009-0000 16-12-416-009-0000 16-13-209-038-0000 16-13-209-038-0000 16-13-21-416-015-00000 16-13-21-416-015-00000 16-13-21-416-015-00000 16-11-21-03-000000 16-11-21-03-000000 16-11-21-03-000000000000000000000000000000 | 2565 W MADISON ST 854 N RIDGEWAY AVE 3035 W LAKE ST 1024 N RIDGEWAY AVE 2120 W MONROE ST 2662 W MONROE ST 2951 W MADISON ST 2915 W MADISON ST 2915 W MADISON ST 2952 W MONROE ST 2999 W MADISON ST 2622 W MONROE ST 2999 W MADISON ST 2622 W MONROE ST 2843 W LAKE ST 2957 W MADISON ST 2007 W LAKE ST 24 N CAMPBELL AVE 2645 W WILCOX ST 214 N ALBANY AVE 2739 W GLADYS AVE 2936 W MADISON ST 191 N TROY ST 627 N AVERS AVE 2551 W LAKE ST 2339 W WARREN BLVD 2668 W ADAMS ST 2527 W LAKE ST 2524 W MAPYOLE AVE 560 N TRUMBULL AVE | Owned by City | C2-2 C1-2 RM-5 M1-2 RS-3 PD 575 RM-5 C1-2 RM-5 C1-2 RM-5 C1-2 C1-2 C1-2 C1-2 C1-2 C1-2 C1-2 C1-2 | 27 NEAR WEST SIDE 27 NEAR WEST SIDE 27 NEAR WEST SIDE 27 NEAR WEST SIDE 27 HUMBOLDT PARK 27 EAST GARFIELD PARK 27 NEAR WEST SIDE 28 HUMBOLDT PARK 27 NEAR WEST SIDE 28 EAST GARFIELD PARK 27 EAST GARFIELD PARK 27 EAST GARFIELD PARK 27 EAST GARFIELD PARK 27 EAST GARFIELD PARK 28 EAST GARFIELD PARK 29 EAST GARFIELD PARK 20 EAST GARFIELD PARK 21 EAST GARFIELD PARK 22 EAST GARFIELD PARK 23 EAST GARFIELD PARK 24 EAST GARFIELD PARK 25 EAST GARFIELD PARK 26 EAST GARFIELD PARK 27 EAST GARFIELD PARK 28 EAST GARFIELD PARK 29 EAST GARFIELD PARK 21 EAST GARFIELD PARK 21 EAST GARFIELD PARK 22 EAST GARFIELD PARK 23 EAST GARFIELD PARK 24 HUMBOLDT PARK 27 HUMBOLDT PARK 27 NEAR WEST SIDE | Partially Verified Verified Verified Unverified Unverif | 10/22/1998 - 1/6/1999 - 1/6/1999 - 1/6/1999 - 1/6/1990 - 1/6/1990 - 1/6/1990 - 1/6/1990 - 1/6/1990 - 1/6/1990 - 1/6/1990 - 1/6/1990 - 1/6/1990 - 1/6/1990 - 1/6/1990 - 1/6/1990 - 1/6/1990 - 1/6/1990 - 1/6/1990 - 1/6/1990 - 1/6/1990 - 1/6/1990 - 1/6/1990 - 1/6/1990 - 1/6/1990 - 1/6/1990 - 1/6/1990 - 1/6/1990 - 1/6/1990 - 1/6/1990 - 1/6/1990 - 1/6/1990 - 1/6/1990 - 1/6/1990 - 1/6/1990 - 1/6/1990 - 1/6/1990 - 1/6/1990 - 1/6/1990 - 1/6/1990 - 1/6/1990 - 1/6/1990 - 1/6/1990 - 1/6/1990 - 1/6/1990 - 1/6/1990 - 1/6/1990 - 1/6/1990 - 1/6/1990 - 1/6/1990 - 1/6/1990 - 1/6/1990 - 1/6/1990 - 1/6/1990 - 1/6/1990 - 1/6/1990 - 1/6/1990 - 1/6/1990 - 1/6/1990 - 1/6/1990 - 1/6/1990 - 1/6/1990 - 1/6/1990 - 1/6/1990 - 1/6/1990 - 1/6/1990 - 1/6/1990 - 1/6/1990 - 1/6/1990 - 1/6/1990 - 1/6/1990 - 1/6/1990 - 1/6/1990 - 1/6/1990 - 1/6/1990 - 1/6/1990 - 1/6/1990 - 1/6/1990 - 1/6/1990 - 1/6/1990 - 1/6/1990 - 1/6/1990 - 1/6/1990 - 1/6/1990 - 1/6/1990 - 1/6/1990 - 1/6/1990 - 1/6/1990 - 1/6/1990 - 1/6/1990 - 1/6/1990 - 1/6/1990 - 1/6/1990 - 1/6/1990 - 1/6/1990 - 1/6/1990 - 1/6/1990 - 1/6/1990 - 1/6/1990 - 1/6/1990 - 1/6/1990 - 1/6/1990 - 1/6/1990 - 1/6/1990 - 1/6/1990 - 1/6/1990 - 1/6/1990 - 1/6/1990 - 1/6/1990 - 1/6/1990 - 1/6/1990 - 1/6/1990 - 1/6/1990 - 1/6/1990 - 1/6/1990 - 1/6/1990 - 1/6/1990 - 1/6/1990 - 1/6/1990 - 1/6/1990 - 1/6/1990 - 1/6/1990 - 1/6/1990 - 1/6/1990 - 1/6/1990 - 1/6/1990 - 1/6/1990 - 1/6/1990 - 1/6/1990 - 1/6/1990 - 1/6/1990 - 1/6/1990 - 1/6/1990 - 1/6/1990 - 1/6/1990 - 1/6/1990 - 1/6/1990 - 1/6/1990 - 1/6/1990 - 1/6/1990 - 1/6/1990 - 1/6/1990 - 1/6/1990 - 1/6/1990 - 1/6/1990 - 1/6/1990 - 1/6/1990 - 1/6/1990 - 1/6/1990 - 1/6/1990 - 1/6/1990 - 1/6/1990 - 1/6/1990 - 1/6/1990 - 1/6/1990 - 1/6/1990 - 1/6/1990 - 1/6/1990 - 1/6/1990 - 1/6/1990 - 1/6/1990 - 1/6/1990 - 1/6/1990 - 1/6/1990 - 1/6/1990 - 1/6/1990 - 1/6/1990 - 1/6/1990 - 1/6/1990 - 1/6/1990 - 1/6/1990 - 1/6/1990 - 1/6/1990 - 1/6/1990 - 1/6/1990 - 1/6/1990 - 1/6/1990 - 1/6/1990 - 1/6/1990 - 1/6/1990 - 1/6/1990 - 1/6/1990 - 1/6/1990 - 1/6/1990 - 1/6/1990 - 1/6/1990 |
| 16-13-202-002-0000 16-02-329-019-0000 16-02-329-019-0000 16-12-320-006-0000 17-18-102-051-0000 16-13-103-010-0000 16-13-103-011-0000 16-13-103-012-0000 16-13-103-011-0000 16-13-103-011-0000 16-13-103-010-0000 16-13-103-010-0000 16-13-103-010-0000 16-13-103-010-0000 16-13-103-010-0000 16-13-103-010-0000 16-13-103-010-0000 16-13-103-010-0000 16-11-113-010-0000 16-11-113-010-0000 16-11-113-010-0000 16-11-113-010-0000 16-11-113-010-0000 16-11-113-010-0000 16-11-113-010-0000 16-11-113-010-0000 16-11-113-010-0000 16-11-113-010-0000 16-11-113-010-0000 16-11-113-010-0000 16-11-113-010-0000 16-11-113-010-0000 16-11-113-010-0000 16-11-113-010-0000 16-11-113-010-0000 16-11-113-010-0000 16-11-113-010-0000 16-11-114-010-0000 16-11-110-0000 16-11-110-0000 16-11-110-00000 16-11-110-00000 16-11-110-00000 16-11-110-00000 | 2565 W MADISON ST 854 N RIDGEWAY AVE 3035 W LAKE ST 1024 N RIDGEWAY AVE 2120 W MONROE ST 2662 W MONROE ST 2921 W MADISON ST 2921 W MADISON ST 2624 W MONROE ST 2624 W MONROE ST 2624 W MONROE ST 2905 W MADISON ST 2622 W MONROE ST 2952 W MADISON ST 2622 W MONROE ST 2007 W LAKE ST 2007 W LAKE ST 24 N CAMPBELL AVE 24 N CAMPBELL AVE 24 N CAMPBELL AVE 24 N CAMPSELL ST 214 N ALBANY AVE 2739 W GLADYS AVE 2936 W MADISON ST 519 N TROY ST 627 N AVERS AVE 2551 W LAKE ST 2339 W WARREN BLVD 2608 W ADAMS ST 2527 W LAKE ST 2528 W MAYPOLE AVE 600 N TRUMBULL AVE | Owned by City | C2-2 C1-2 RM-5 M1-2 RS-3 PD 575 RM-5 C1-2 RM-5 C1-2 RM-5 C1-2 C1-2 C1-2 C1-2 C1-2 M1-1 M1-2 RT-4 RT-4 RT-4 RT-4 PD 843 PMD 4 RS-3 RS-3 RS-3 RS-3 RS-3 RS-3 RS-3 RS-3 | 27 NEAR WEST SIDE 27 NEAR WEST SIDE 27 NEAR WEST SIDE 27 NEAR WEST SIDE 27 HUMBOLDT PARK 27 EAST GARRIELD PARK 27 EAST GARRIELD PARK 27 NEAR WEST SIDE 27 EAST GARRIELD PARK 27 EAST GARRIELD PARK 28 EAST GARRIELD PARK 29 EAST GARRIELD PARK 20 EAST GARRIELD PARK 21 EAST GARRIELD PARK 22 EAST GARRIELD PARK 23 EAST GARRIELD PARK 24 EAST GARRIELD PARK 25 EAST GARRIELD PARK 26 EAST GARRIELD PARK 27 EAST GARRIELD PARK 28 EAST GARRIELD PARK 29 EAST GARRIELD PARK 21 EAST GARRIELD PARK 22 EAST GARRIELD PARK 23 EAST GARRIELD PARK 24 EAST GARRIELD PARK 25 EAST GARRIELD PARK 26 EAST GARRIELD PARK 27 EAST GARRIELD PARK 28 EAST GARRIELD PARK 29 EAST GARRIELD PARK 21 EAST GARRIELD PARK 22 EAST GARRIELD PARK 23 HUMBOLDT PARK 24 HUMBOLDT PARK 25 NEAR WEST SIDE 26 NEAR WEST SIDE 27 NEAR WEST SIDE | Partially Verified Verified Verified Unverified | 10/22/1998 - 1/6/1999 - 1/6/1999 - 1/6/1999 - 1/6/1990 - 1/6/1990 - 1/6/1990 - 1/6/1990 - 1/6/1990 - 1/6/1990 - 1/6/1990 - 1/6/1990 - 1/6/1990 - 1/6/1990 - 1/6/1990 - 1/6/1990 - 1/6/1990 - 1/6/1990 - 1/6/1990 - 1/6/1990 - 1/6/1990 - 1/6/1990 - 1/6/1990 - 1/6/1990 - 1/6/1990 - 1/6/1990 - 1/6/1990 - 1/6/1990 - 1/6/1990 - 1/6/1990 - 1/6/1990 - 1/6/1990 - 1/6/1990 - 1/6/1990 - 1/6/1990 - 1/6/1990 - 1/6/1990 - 1/6/1990 - 1/6/1990 - 1/6/1990 - 1/6/1990 - 1/6/1990 - 1/6/1990 - 1/6/1990 - 1/6/1990 - 1/6/1990 - 1/6/1990 - 1/6/1990 - 1/6/1990 - 1/6/1990 - 1/6/1990 - 1/6/1990 - 1/6/1990 - 1/6/1990 - 1/6/1990 - 1/6/1990 - 1/6/1990 - 1/6/1990 - 1/6/1990 - 1/6/1990 - 1/6/1990 - 1/6/1990 - 1/6/1990 - 1/6/1990 - 1/6/1990 - 1/6/1990 - 1/6/1990 - 1/6/1990 - 1/6/1990 - 1/6/1990 - 1/6/1990 - 1/6/1990 - 1/6/1990 - 1/6/1990 - 1/6/1990 - 1/6/1990 - 1/6/1990 - 1/6/1990 - 1/6/1990 - 1/6/1990 - 1/6/1990 - 1/6/1990 - 1/6/1990 - 1/6/1990 - 1/6/1990 - 1/6/1990 - 1/6/1990 - 1/6/1990 - 1/6/1990 - 1/6/1990 - 1/6/1990 - 1/6/1990 - 1/6/1990 - 1/6/1990 - 1/6/1990 - 1/6/1990 - 1/6/1990 - 1/6/1990 - 1/6/1990 - 1/6/1990 - 1/6/1990 - 1/6/1990 - 1/6/1990 - 1/6/1990 - 1/6/1990 - 1/6/1990 - 1/6/1990 - 1/6/1990 - 1/6/1990 - 1/6/1990 - 1/6/1990 - 1/6/1990 - 1/6/1990 - 1/6/1990 - 1/6/1990 - 1/6/1990 - 1/6/1990 - 1/6/1990 - 1/6/1990 - 1/6/1990 - 1/6/1990 - 1/6/1990 - 1/6/1990 - 1/6/1990 - 1/6/1990 - 1/6/1990 - 1/6/1990 - 1/6/1990 - 1/6/1990 - 1/6/1990 - 1/6/1990 - 1/6/1990 - 1/6/1990 - 1/6/1990 - 1/6/1990 - 1/6/1990 - 1/6/1990 - 1/6/1990 - 1/6/1990 - 1/6/1990 - 1/6/1990 - 1/6/1990 - 1/6/1990 - 1/6/1990 - 1/6/1990 - 1/6/1990 - 1/6/1990 - 1/6/1990 - 1/6/1990 - 1/6/1990 - 1/6/1990 - 1/6/1990 - 1/6/1990 - 1/6/1990 - 1/6/1990 - 1/6/1990 - 1/6/1990 - 1/6/1990 - 1/6/1990 - 1/6/1990 - 1/6/1990 - 1/6/1990 - 1/6/1990 - 1/6/1990 - 1/6/1990 - 1/6/1990 - 1/6/1990 - 1/6/1990 - 1/6/1990 - 1/6/1990 - 1/6/1990 - 1/6/1990 - 1/6/1990 - 1/6/1990 - 1/6/1990 - 1/6/1990 - 1/6/1990 - 1/6/1990 - 1/6/1990 - 1/6/1990 - 1/6/1990 - 1/6/1990 - 1/6/1990 - 1/6/1990 - 1/6/1990 - 1/6/1990 |
| 16-13-202-002-0000 16-02-329-019-0000 16-12-320-006-0000 16-12-313-036-0000 17-18-102-051-0000 16-13-103-011-0000 16-13-103-011-0000 16-13-103-011-0000 16-13-103-011-0000 16-13-201-015-0000 16-13-201-015-0000 16-13-201-016-0000 16-13-103-0000 16-13-105-001-0000 16-13-105-001-0000 16-13-105-001-0000 16-13-105-001-0000 16-13-105-001-0000 16-13-105-001-0000 16-13-105-001-0000 16-13-105-001-0000 16-13-105-001-0000 16-13-105-001-0000 16-13-209-007-0000 16-13-209-007-0000 16-13-209-0000 16-13-209-0000 16-12-16-009-0000 16-12-16-009-0000 16-12-16-16-009-0000 16-12-16-16-000000 16-12-16-16-000000 16-12-16-16-000000 16-11-21-16-000000 16-11-21-16-0000000000000000000000000000 | 2565 W MADISON ST 854 N RIDGEWAY AVE 3035 W LAKE ST 1024 N RIDGEWAY AVE 2120 W MONROE ST 2662 W MONROE ST 2921 W MADISON ST 2915 W MADISON ST 2915 W MADISON ST 2909 W MADISON ST 2624 W MONROE ST 2909 W MADISON ST 2622 W MONROE ST 2843 W LAKE ST 2957 W MADISON ST 2622 W MONROE ST 2843 W LAKE ST 2957 W MADISON ST 2007 W LAKE ST 24 N CAMPBELL AVE 2645 W WILCOX ST 214 N ALBANY AVE 2739 W GLADYS AVE 2739 W GLADYS AVE 2739 W GLADYS AVE 2739 W GLADYS ST 519 N TROY ST 627 N AVERS AVE 2551 W LAKE ST 2339 W WARREN BLVD 2608 W ADAMS ST 2527 W LAKE ST 2527 W LAKE ST 2528 W MAYPOLE AVE 600 N TRUMBULL AVE 2530 W MAYPOLE AVE 1700 W MADISON ST | Owned by City | C2-2 C1-2 RM-5 M1-2 RS-3 PD 575 RM-5 C1-2 C1-2 RM-5 C1-2 C1-2 C1-2 C1-2 C1-2 M1-1 RT-4 RT-4 C1-2 RS-3 RS-3 RS-3 RS-3 PMD 4 RT-4 PD 843 PMD 4 RS-3 | 27 NEAR WEST SIDE 27 NEAR WEST SIDE 27 NEAR WEST SIDE 27 HEAR WEST SIDE 27 EAST GARFIELD PARK 27 NEAR WEST SIDE 27 EAST GARFIELD PARK 27 EAST GARFIELD PARK 28 EAST GARFIELD PARK 29 EAST GARFIELD PARK 20 EAST GARFIELD PARK 21 EAST GARFIELD PARK 22 EAST GARFIELD PARK 23 EAST GARFIELD PARK 24 EAST GARFIELD PARK 25 EAST GARFIELD PARK 26 EAST GARFIELD PARK 27 EAST GARFIELD PARK 28 EAST GARFIELD PARK 29 EAST GARFIELD PARK 21 EAST GARFIELD PARK 21 EAST GARFIELD PARK 22 EAST GARFIELD PARK 23 EAST GARFIELD PARK 24 HUMBOLDT PARK 25 HUMBOLDT PARK 26 NEAR WEST SIDE 27 NEAR WEST SIDE 27 EAST GARFIELD PARK 27 NEAR WEST SIDE 27 EAST GARFIELD PARK 28 NEAR WEST SIDE 27 NEAR WEST SIDE | Partially Verified Verified Verified Unverified | 10/22/1998 - 1/6/1999 - 1/6/1999 - 1/6/1999 - 1/6/1990 - 1/6/1990 - 1/6/1990 - 1/6/1990 - 1/6/1990 - 1/6/1990 - 1/6/1990 - 1/6/1990 - 1/6/1990 - 1/6/1990 - 1/6/1990 - 1/6/1990 - 1/6/1990 - 1/6/1990 - 1/6/1990 - 1/6/1990 - 1/6/1990 - 1/6/1990 - 1/6/1990 - 1/6/1990 - 1/6/1990 - 1/6/1990 - 1/6/1990 - 1/6/1990 - 1/6/1990 - 1/6/1990 - 1/6/1990 - 1/6/1990 - 1/6/1990 - 1/6/1990 - 1/6/1990 - 1/6/1990 - 1/6/1990 - 1/6/1990 - 1/6/1990 - 1/6/1990 - 1/6/1990 - 1/6/1990 - 1/6/1990 - 1/6/1990 - 1/6/1990 - 1/6/1990 - 1/6/1990 - 1/6/1990 - 1/6/1990 - 1/6/1990 - 1/6/1990 - 1/6/1990 - 1/6/1990 - 1/6/1990 - 1/6/1990 - 1/6/1990 - 1/6/1990 - 1/6/1990 - 1/6/1990 - 1/6/1990 - 1/6/1990 - 1/6/1990 - 1/6/1990 - 1/6/1990 - 1/6/1990 - 1/6/1990 - 1/6/1990 - 1/6/1990 - 1/6/1990 - 1/6/1990 - 1/6/1990 - 1/6/1990 - 1/6/1990 - 1/6/1990 - 1/6/1990 - 1/6/1990 - 1/6/1990 - 1/6/1990 - 1/6/1990 - 1/6/1990 - 1/6/1990 - 1/6/1990 - 1/6/1990 - 1/6/1990 - 1/6/1990 - 1/6/1990 - 1/6/1990 - 1/6/1990 - 1/6/1990 - 1/6/1990 - 1/6/1990 - 1/6/1990 - 1/6/1990 - 1/6/1990 - 1/6/1990 - 1/6/1990 - 1/6/1990 - 1/6/1990 - 1/6/1990 - 1/6/1990 - 1/6/1990 - 1/6/1990 - 1/6/1990 - 1/6/1990 - 1/6/1990 - 1/6/1990 - 1/6/1990 - 1/6/1990 - 1/6/1990 - 1/6/1990 - 1/6/1990 - 1/6/1990 - 1/6/1990 - 1/6/1990 - 1/6/1990 - 1/6/1990 - 1/6/1990 - 1/6/1990 - 1/6/1990 - 1/6/1990 - 1/6/1990 - 1/6/1990 - 1/6/1990 - 1/6/1990 - 1/6/1990 - 1/6/1990 - 1/6/1990 - 1/6/1990 - 1/6/1990 - 1/6/1990 - 1/6/1990 - 1/6/1990 - 1/6/1990 - 1/6/1990 - 1/6/1990 - 1/6/1990 - 1/6/1990 - 1/6/1990 - 1/6/1990 - 1/6/1990 - 1/6/1990 - 1/6/1990 - 1/6/1990 - 1/6/1990 - 1/6/1990 - 1/6/1990 - 1/6/1990 - 1/6/1990 - 1/6/1990 - 1/6/1990 - 1/6/1990 - 1/6/1990 - 1/6/1990 - 1/6/1990 - 1/6/1990 - 1/6/1990 - 1/6/1990 - 1/6/1990 - 1/6/1990 - 1/6/1990 - 1/6/1990 - 1/6/1990 - 1/6/1990 - 1/6/1990 - 1/6/1990 - 1/6/1990 - 1/6/1990 - 1/6/1990 - 1/6/1990 - 1/6/1990 - 1/6/1990 - 1/6/1990 - 1/6/1990 - 1/6/1990 - 1/6/1990 - 1/6/1990 - 1/6/1990 - 1/6/1990 - 1/6/1990 - 1/6/1990 - 1/6/1990 - 1/6/1990 - 1/6/1990 - 1/6/1990 - 1/6/1990 - 1/6/1990 |
| 16-13-202-002-0000 16-02-329-019-0000 16-02-313-036-0000 17-18-102-051-0000 16-13-103-011-0000 16-13-103-011-0000 16-13-103-011-0000 16-13-103-012-0000 16-13-103-014-0000 16-13-103-014-0000 16-13-103-014-0000 16-13-105-001-0000 16-13-105-001-0000 16-13-105-001-0000 16-13-105-001-0000 16-13-105-001-0000 16-13-209-007-0000 16-13-230-0000 16-13-230-0000 16-13-230-0000 16-13-230-00000 16-13-230-0000 16-13-2416-009-0000 16-13-2416-009-0000 16-13-2416-009-0000 16-13-2446-0000 16-13-2446-015-0000 16-13-2446-015-0000 16-13-2446-015-0000 16-13-2446-015-0000 16-13-2446-015-0000 16-13-2446-015-0000 16-13-2446-015-0000 16-13-245-015-0000 16-13-245-015-0000 16-13-309-038-0000 16-13-309-038-0000 16-13-309-038-0000 16-13-309-038-0000 16-13-309-038-0000 16-13-309-038-0000 16-13-309-038-0000 16-13-309-038-0000 16-13-309-038-0000 16-13-309-038-0000 16-13-309-038-0000 16-13-309-038-0000 16-13-309-038-0000 16-13-309-038-0000 | 2565 W MADISON ST 854 N RIDGEWAY AVE 3035 W LAKE ST 1024 N RIDGEWAY AVE 2120 W MONROE ST 2662 W MONROE ST 2951 W MADISON ST 2915 W MADISON ST 2915 W MADISON ST 2952 W MONROE ST 2999 W MADISON ST 2622 W MONROE ST 2999 W MADISON ST 2622 W MONROE ST 2843 W LAKE ST 2957 W MADISON ST 2007 W LAKE ST 24 N CAMPBELL AVE 2645 W WILCOX ST 214 N ALBANY AVE 2739 W GLADYS AVE 2739 W GLADYS AVE 2936 W MADISON ST 519 N TROY ST 627 N AVERS AVE 2551 W LAKE ST 2339 W WARREN BLVD 2668 W ADAMS ST 2527 W LAKE ST 2527 W LAKE ST 2527 W LAKE ST 2528 W MAPPOLE AVE 600 N TRUMBULL AVE 2530 W MAPPOLE AVE 600 N TRUMBULL AVE 2530 W MAPPOLE AVE 1700 W MADISON ST 1658 W MADISON ST | Owned by City | C2-2 C1-2 RM-5 M1-2 RS-3 PD 575 RM-5 C1-2 RM-5 C1-2 RM-5 C1-2 C1-2 C1-2 C1-2 C1-2 C1-2 RT-4 RT-4 C1-2 RS-3 PMD 4 RT-4 RS-3 PMD 4 RS-3 PMD 4 RS-3 PMD 5 RS-3 PMD 6 RS-3 PMD 6 RS-3 PMD 6 RS-3 PMD 7 RS-3 PMD 6 RS-3 PMD 7 RS-3 PMD 6 RS-3 PMD 7 RS-3 PMD 1 RS-3 RS-3 RS-3 RS-3 RS-3 RS-3 RS-3 RS-3 | 27 NEAR WEST SIDE 27 NEAR WEST SIDE 27 NEAR WEST SIDE 27 NEAR WEST SIDE 27 HUMBOLDT PARK 27 EAST GARFIELD PARK 27 HUMBOLDT PARK 27 NEAR WEST SIDE 28 EAST GARFIELD PARK 27 EAST GARFIELD PARK 28 EAST GARFIELD PARK 29 EAST GARFIELD PARK 21 EAST GARFIELD PARK 21 EAST GARFIELD PARK 22 EAST GARFIELD PARK 23 EAST GARFIELD PARK 24 EAST GARFIELD PARK 25 EAST GARFIELD PARK 26 EAST GARFIELD PARK 27 EAST GARFIELD PARK 27 HUMBOLDT PARK 28 HUMBOLDT PARK 29 NEAR WEST SIDE 21 NEAR WEST SIDE 27 NEAR WEST SIDE | Partially Verified Verified Verified Unverified Unverif | 10/22/1998 - 1/6/1999 - 1/6/1999 - 1/6/1999 - 1/6/1990 - 1/6/1990 - 1/6/1990 - 1/6/1990 - 1/6/1990 - 1/6/1990 - 1/6/1990 - 1/6/1990 - 1/6/1990 - 1/6/1990 - 1/6/1990 - 1/6/1990 - 1/6/1990 - 1/6/1990 - 1/6/1990 - 1/6/1990 - 1/6/1990 - 1/6/1990 - 1/6/1990 - 1/6/1990 - 1/6/1990 - 1/6/1990 - 1/6/1990 - 1/6/1990 - 1/6/1990 - 1/6/1990 - 1/6/1990 - 1/6/1990 - 1/6/1990 - 1/6/1990 - 1/6/1990 - 1/6/1990 - 1/6/1990 - 1/6/1990 - 1/6/1990 - 1/6/1990 - 1/6/1990 - 1/6/1990 - 1/6/1990 - 1/6/1990 - 1/6/1990 - 1/6/1990 - 1/6/1990 - 1/6/1990 - 1/6/1990 - 1/6/1990 - 1/6/1990 - 1/6/1990 - 1/6/1990 - 1/6/1990 - 1/6/1990 - 1/6/1990 - 1/6/1990 - 1/6/1990 - 1/6/1990 - 1/6/1990 - 1/6/1990 - 1/6/1990 - 1/6/1990 - 1/6/1990 - 1/6/1990 - 1/6/1990 - 1/6/1990 - 1/6/1990 - 1/6/1990 - 1/6/1990 - 1/6/1990 - 1/6/1990 - 1/6/1990 - 1/6/1990 - 1/6/1990 - 1/6/1990 - 1/6/1990 - 1/6/1990 - 1/6/1990 - 1/6/1990 - 1/6/1990 - 1/6/1990 - 1/6/1990 - 1/6/1990 - 1/6/1990 - 1/6/1990 - 1/6/1990 - 1/6/1990 - 1/6/1990 - 1/6/1990 - 1/6/1990 - 1/6/1990 - 1/6/1990 - 1/6/1990 - 1/6/1990 - 1/6/1990 - 1/6/1990 - 1/6/1990 - 1/6/1990 - 1/6/1990 - 1/6/1990 - 1/6/1990 - 1/6/1990 - 1/6/1990 - 1/6/1990 - 1/6/1990 - 1/6/1990 - 1/6/1990 - 1/6/1990 - 1/6/1990 - 1/6/1990 - 1/6/1990 - 1/6/1990 - 1/6/1990 - 1/6/1990 - 1/6/1990 - 1/6/1990 - 1/6/1990 - 1/6/1990 - 1/6/1990 - 1/6/1990 - 1/6/1990 - 1/6/1990 - 1/6/1990 - 1/6/1990 - 1/6/1990 - 1/6/1990 - 1/6/1990 - 1/6/1990 - 1/6/1990 - 1/6/1990 - 1/6/1990 - 1/6/1990 - 1/6/1990 - 1/6/1990 - 1/6/1990 - 1/6/1990 - 1/6/1990 - 1/6/1990 - 1/6/1990 - 1/6/1990 - 1/6/1990 - 1/6/1990 - 1/6/1990 - 1/6/1990 - 1/6/1990 - 1/6/1990 - 1/6/1990 - 1/6/1990 - 1/6/1990 - 1/6/1990 - 1/6/1990 - 1/6/1990 - 1/6/1990 - 1/6/1990 - 1/6/1990 - 1/6/1990 - 1/6/1990 - 1/6/1990 - 1/6/1990 - 1/6/1990 - 1/6/1990 - 1/6/1990 - 1/6/1990 - 1/6/1990 - 1/6/1990 - 1/6/1990 - 1/6/1990 - 1/6/1990 - 1/6/1990 - 1/6/1990 - 1/6/1990 - 1/6/1990 - 1/6/1990 - 1/6/1990 - 1/6/1990 - 1/6/1990 - 1/6/1990 - 1/6/1990 - 1/6/1990 - 1/6/1990 - 1/6/1990 - 1/6/1990 - 1/6/1990 - 1/6/1990 - 1/6/1990 |
| 16-13-202-002-0000 16-02-329-019-0000 16-02-329-019-0000 16-12-320-006-0000 17-18-102-051-0000 16-13-103-010-0000 16-13-103-011-0000 16-13-103-011-0000 16-13-103-011-0000 16-13-103-011-0000 16-13-201-015-0000 16-13-201-016-0000 16-13-203-00000 16-13-103-010-0000 16-13-103-010-0000 16-13-103-010-0000 16-13-103-00000 16-13-103-00000 16-13-103-00000 16-12-312-027-0000 16-13-23-006-00000 16-12-312-027-0000 16-13-23-006-00000 16-12-107-012-0000 16-12-107-012-0000 16-12-107-012-0000 16-12-107-012-0000 16-12-107-012-0000 16-12-107-012-0000 16-12-107-012-0000 16-12-107-012-0000 16-12-107-012-0000 16-12-107-012-0000 16-12-107-012-0000 16-12-107-012-0000 16-12-107-012-0000 16-12-107-012-0000 16-12-107-012-0000 16-12-107-012-0000 16-12-107-012-0000 16-12-107-012-0000 16-12-107-012-0000 16-12-107-012-0000 16-12-107-012-0000 16-12-107-012-0000 16-12-107-012-0000 16-12-107-012-0000 16-12-107-012-0000 16-12-107-012-0000 16-12-107-012-0000 16-12-107-012-0000 16-12-107-012-0000 16-12-107-012-0000 16-12-107-012-0000 | 2565 W MADISON ST 854 N RIDGEWAY AVE 3035 W LAKE ST 1024 N RIDGEWAY AVE 2120 W MONROE ST 2662 W MONROE ST 2921 W MADISON ST 2915 W MADISON ST 2915 W MADISON ST 2915 W MADISON ST 2624 W MONROE ST 2909 W MADISON ST 2624 W MONROE ST 2843 W LAKE ST 2957 W MADISON ST 2007 W LAKE ST 24 N CAMPBELL AVE 24 N CAMPBELL AVE 24 N CAMPBELL AVE 24 N CAMPSELL ST 214 N ALBANY AVE 2739 W GLADYS AVE 2739 W GLADYS AVE 2739 W GLADYS AVE 2739 W GLADYS AVE 2739 W WAREN ST 519 N TROY ST 627 N AVERS AVE 2551 W LAKE ST 2339 W WARREN BLVD 2608 W ADAMS ST 2527 W LAKE ST 2548 W MAYPOLE AVE 600 N TRUMBULL AVE 2530 W MAYPOLE AVE 1700 W MADISON ST 1658 W MADISON ST 1158 N FEDZIE AVE | Owned by City | C2-2 C1-2 RM-5 M1-2 RS-3 PD 575 RM-5 C1-2 C1-2 RM-5 M1-2 C1-2 C1-2 C1-2 M1-1 M1-2 RT-4 RT-4 RT-4 RT-4 PD 843 PMD 4 RT-4 PD 843 PMD 4 RS-3 PMD 4 RS-3 PMD 4 RS-3 RS-3 RS-3 RS-3 RS-3 RS-3 RS-3 RS-3 | 27 NEAR WEST SIDE 27 HUMBOLDT PARK 27 EAST GARFIELD PARK 27 NEAR WEST SIDE 27 EAST GARFIELD PARK 27 EAST GARFIELD PARK 27 EAST GARFIELD PARK 28 EAST GARFIELD PARK 29 EAST GARFIELD PARK 20 EAST GARFIELD PARK 21 EAST GARFIELD PARK 22 EAST GARFIELD PARK 23 EAST GARFIELD PARK 24 EAST GARFIELD PARK 25 EAST GARFIELD PARK 26 EAST GARFIELD PARK 27 EAST GARFIELD PARK 28 EAST GARFIELD PARK 29 EAST GARFIELD PARK 21 EAST GARFIELD PARK 22 EAST GARFIELD PARK 23 EAST GARFIELD PARK 24 EAST GARFIELD PARK 25 EAST GARFIELD PARK 26 EAST GARFIELD PARK 27 EAST GARFIELD PARK 28 EAST GARFIELD PARK 29 EAST GARFIELD PARK 21 EAST GARFIELD PARK 22 EAST GARFIELD PARK 23 EAST GARFIELD PARK 24 EAST GARFIELD PARK 25 HUMBOLDT PARK 26 EAST GARFIELD PARK 27 NEAR WEST SIDE 28 EAST GARFIELD PARK | Partially Verified Verified Verified Unverified | 10/22/1998 - 1/6/1999 - 1/6/1999 - 1/6/1999 - 1/6/1990 - 1/6/1990 - 1/6/1990 - 1/6/1990 - 1/6/1990 - 1/6/1990 - 1/6/1990 - 1/6/1990 - 1/6/1990 - 1/6/1990 - 1/6/1990 - 1/6/1990 - 1/6/1990 - 1/6/1990 - 1/6/1990 - 1/6/1990 - 1/6/1990 - 1/6/1990 - 1/6/1990 - 1/6/1990 - 1/6/1990 - 1/6/1990 - 1/6/1990 - 1/6/1990 - 1/6/1990 - 1/6/1990 - 1/6/1990 - 1/6/1990 - 1/6/1990 - 1/6/1990 - 1/6/1990 - 1/6/1990 - 1/6/1990 - 1/6/1990 - 1/6/1990 - 1/6/1990 - 1/6/1990 - 1/6/1990 - 1/6/1990 - 1/6/1990 - 1/6/1990 - 1/6/1990 - 1/6/1990 - 1/6/1990 - 1/6/1990 - 1/6/1990 - 1/6/1990 - 1/6/1990 - 1/6/1990 - 1/6/1990 - 1/6/1990 - 1/6/1990 - 1/6/1990 - 1/6/1990 - 1/6/1990 - 1/6/1990 - 1/6/1990 - 1/6/1990 - 1/6/1990 - 1/6/1990 - 1/6/1990 - 1/6/1990 - 1/6/1990 - 1/6/1990 - 1/6/1990 - 1/6/1990 - 1/6/1990 - 1/6/1990 - 1/6/1990 - 1/6/1990 - 1/6/1990 - 1/6/1990 - 1/6/1990 - 1/6/1990 - 1/6/1990 - 1/6/1990 - 1/6/1990 - 1/6/1990 - 1/6/1990 - 1/6/1990 - 1/6/1990 - 1/6/1990 - 1/6/1990 - 1/6/1990 - 1/6/1990 - 1/6/1990 - 1/6/1990 - 1/6/1990 - 1/6/1990 - 1/6/1990 - 1/6/1990 - 1/6/1990 - 1/6/1990 - 1/6/1990 - 1/6/1990 - 1/6/1990 - 1/6/1990 - 1/6/1990 - 1/6/1990 - 1/6/1990 - 1/6/1990 - 1/6/1990 - 1/6/1990 - 1/6/1990 - 1/6/1990 - 1/6/1990 - 1/6/1990 - 1/6/1990 - 1/6/1990 - 1/6/1990 - 1/6/1990 - 1/6/1990 - 1/6/1990 - 1/6/1990 - 1/6/1990 - 1/6/1990 - 1/6/1990 - 1/6/1990 - 1/6/1990 - 1/6/1990 - 1/6/1990 - 1/6/1990 - 1/6/1990 - 1/6/1990 - 1/6/1990 - 1/6/1990 - 1/6/1990 - 1/6/1990 - 1/6/1990 - 1/6/1990 - 1/6/1990 - 1/6/1990 - 1/6/1990 - 1/6/1990 - 1/6/1990 - 1/6/1990 - 1/6/1990 - 1/6/1990 - 1/6/1990 - 1/6/1990 - 1/6/1990 - 1/6/1990 - 1/6/1990 - 1/6/1990 - 1/6/1990 - 1/6/1990 - 1/6/1990 - 1/6/1990 - 1/6/1990 - 1/6/1990 - 1/6/1990 - 1/6/1990 - 1/6/1990 - 1/6/1990 - 1/6/1990 - 1/6/1990 - 1/6/1990 - 1/6/1990 - 1/6/1990 - 1/6/1990 - 1/6/1990 - 1/6/1990 - 1/6/1990 - 1/6/1990 - 1/6/1990 - 1/6/1990 - 1/6/1990 - 1/6/1990 - 1/6/1990 - 1/6/1990 - 1/6/1990 - 1/6/1990 - 1/6/1990 - 1/6/1990 - 1/6/1990 - 1/6/1990 - 1/6/1990 - 1/6/1990 - 1/6/1990 - 1/6/1990 - 1/6/1990 - 1/6/1990 |
| 16-13-202-002-0000 16-02-329-019-0000 16-02-313-036-0000 17-18-102-051-0000 16-13-103-011-0000 16-13-103-011-0000 16-13-103-011-0000 16-13-103-012-0000 16-13-103-014-0000 16-13-103-014-0000 16-13-103-014-0000 16-13-105-001-0000 16-13-105-001-0000 16-13-105-001-0000 16-13-105-001-0000 16-13-105-001-0000 16-13-209-007-0000 16-13-230-0000 16-13-230-0000 16-13-230-0000 16-13-230-00000 16-13-230-0000 16-13-2416-009-0000 16-13-2416-009-0000 16-13-2416-009-0000 16-13-2446-0000 16-13-2446-015-0000 16-13-2446-015-0000 16-13-2446-015-0000 16-13-2446-015-0000 16-13-2446-015-0000 16-13-2446-015-0000 16-13-2446-015-0000 16-13-245-015-0000 16-13-245-015-0000 16-13-309-038-0000 16-13-309-038-0000 16-13-309-038-0000 16-13-309-038-0000 16-13-309-038-0000 16-13-309-038-0000 16-13-309-038-0000 16-13-309-038-0000 16-13-309-038-0000 16-13-309-038-0000 16-13-309-038-0000 16-13-309-038-0000 16-13-309-038-0000 16-13-309-038-0000 | 2565 W MADISON ST 854 N RIDGEWAY AVE 3035 W LAKE ST 1024 N RIDGEWAY AVE 2120 W MONROE ST 2662 W MONROE ST 2951 W MADISON ST 2915 W MADISON ST 2915 W MADISON ST 2952 W MONROE ST 2999 W MADISON ST 2622 W MONROE ST 2999 W MADISON ST 2622 W MONROE ST 2843 W LAKE ST 2957 W MADISON ST 2007 W LAKE ST 24 N CAMPBELL AVE 2645 W WILCOX ST 214 N ALBANY AVE 2739 W GLADYS AVE 2739 W GLADYS AVE 2936 W MADISON ST 519 N TROY ST 627 N AVERS AVE 2551 W LAKE ST 2339 W WARREN BLVD 2668 W ADAMS ST 2527 W LAKE ST 2527 W LAKE ST 2527 W LAKE ST 2528 W MAPPOLE AVE 600 N TRUMBULL AVE 2530 W MAPPOLE AVE 600 N TRUMBULL AVE 2530 W MAPPOLE AVE 1700 W MADISON ST 1658 W MADISON ST | Owned by City | C2-2 C1-2 RM-5 M1-2 RS-3 PD 575 RM-5 C1-2 RM-5 C1-2 RM-5 C1-2 C1-2 C1-2 C1-2 C1-2 C1-2 RT-4 RT-4 C1-2 RS-3 PMD 4 RT-4 RS-3 PMD 4 RS-3 PMD 4 RS-3 PMD 5 RS-3 PMD 6 RS-3 PMD 6 RS-3 PMD 6 RS-3 PMD 7 RS-3 PMD 6 RS-3 PMD 7 RS-3 PMD 6 RS-3 PMD 7 RS-3 PMD 1 RS-3 RS-3 RS-3 RS-3 RS-3 RS-3 RS-3 RS-3 | 27 NEAR WEST SIDE 27 NEAR WEST SIDE 27 NEAR WEST SIDE 27 NEAR WEST SIDE 27 HUMBOLDT PARK 27 EAST GARFIELD PARK 27 HUMBOLDT PARK 27 NEAR WEST SIDE 28 EAST GARFIELD PARK 27 EAST GARFIELD PARK 28 EAST GARFIELD PARK 29 EAST GARFIELD PARK 21 EAST GARFIELD PARK 21 EAST GARFIELD PARK 22 EAST GARFIELD PARK 23 EAST GARFIELD PARK 24 EAST GARFIELD PARK 25 EAST GARFIELD PARK 26 EAST GARFIELD PARK 27 EAST GARFIELD PARK 27 HUMBOLDT PARK 28 HUMBOLDT PARK 29 NEAR WEST SIDE 21 NEAR WEST SIDE 27 NEAR WEST SIDE | Partially Verified Verified Verified Unverified Unverif | 10/22/1998 - 1/6/1999 - 1/6/1999 - 1/6/1999 - 1/6/1990 - 1/6/1990 - 1/6/1990 - 1/6/1990 - 1/6/1990 - 1/6/1990 - 1/6/1990 - 1/6/1990 - 1/6/1990 - 1/6/1990 - 1/6/1990 - 1/6/1990 - 1/6/1990 - 1/6/1990 - 1/6/1990 - 1/6/1990 - 1/6/1990 - 1/6/1990 - 1/6/1990 - 1/6/1990 - 1/6/1990 - 1/6/1990 - 1/6/1990 - 1/6/1990 - 1/6/1990 - 1/6/1990 - 1/6/1990 - 1/6/1990 - 1/6/1990 - 1/6/1990 - 1/6/1990 - 1/6/1990 - 1/6/1990 - 1/6/1990 - 1/6/1990 - 1/6/1990 - 1/6/1990 - 1/6/1990 - 1/6/1990 - 1/6/1990 - 1/6/1990 - 1/6/1990 - 1/6/1990 - 1/6/1990 - 1/6/1990 - 1/6/1990 - 1/6/1990 - 1/6/1990 - 1/6/1990 - 1/6/1990 - 1/6/1990 - 1/6/1990 - 1/6/1990 - 1/6/1990 - 1/6/1990 - 1/6/1990 - 1/6/1990 - 1/6/1990 - 1/6/1990 - 1/6/1990 - 1/6/1990 - 1/6/1990 - 1/6/1990 - 1/6/1990 - 1/6/1990 - 1/6/1990 - 1/6/1990 - 1/6/1990 - 1/6/1990 - 1/6/1990 - 1/6/1990 - 1/6/1990 - 1/6/1990 - 1/6/1990 - 1/6/1990 - 1/6/1990 - 1/6/1990 - 1/6/1990 - 1/6/1990 - 1/6/1990 - 1/6/1990 - 1/6/1990 - 1/6/1990 - 1/6/1990 - 1/6/1990 - 1/6/1990 - 1/6/1990 - 1/6/1990 - 1/6/1990 - 1/6/1990 - 1/6/1990 - 1/6/1990 - 1/6/1990 - 1/6/1990 - 1/6/1990 - 1/6/1990 - 1/6/1990 - 1/6/1990 - 1/6/1990 - 1/6/1990 - 1/6/1990 - 1/6/1990 - 1/6/1990 - 1/6/1990 - 1/6/1990 - 1/6/1990 - 1/6/1990 - 1/6/1990 - 1/6/1990 - 1/6/1990 - 1/6/1990 - 1/6/1990 - 1/6/1990 - 1/6/1990 - 1/6/1990 - 1/6/1990 - 1/6/1990 - 1/6/1990 - 1/6/1990 - 1/6/1990 - 1/6/1990 - 1/6/1990 - 1/6/1990 - 1/6/1990 - 1/6/1990 - 1/6/1990 - 1/6/1990 - 1/6/1990 - 1/6/1990 - 1/6/1990 - 1/6/1990 - 1/6/1990 - 1/6/1990 - 1/6/1990 - 1/6/1990 - 1/6/1990 - 1/6/1990 - 1/6/1990 - 1/6/1990 - 1/6/1990 - 1/6/1990 - 1/6/1990 - 1/6/1990 - 1/6/1990 - 1/6/1990 - 1/6/1990 - 1/6/1990 - 1/6/1990 - 1/6/1990 - 1/6/1990 - 1/6/1990 - 1/6/1990 - 1/6/1990 - 1/6/1990 - 1/6/1990 - 1/6/1990 - 1/6/1990 - 1/6/1990 - 1/6/1990 - 1/6/1990 - 1/6/1990 - 1/6/1990 - 1/6/1990 - 1/6/1990 - 1/6/1990 - 1/6/1990 - 1/6/1990 - 1/6/1990 - 1/6/1990 - 1/6/1990 - 1/6/1990 - 1/6/1990 - 1/6/1990 - 1/6/1990 - 1/6/1990 - 1/6/1990 - 1/6/1990 - 1/6/1990 - 1/6/1990 - 1/6/1990 - 1/6/1990 - 1/6/1990 |

| 16-12-320-023-0000 17-18-115-007-0000 | | | | | | |
|-----------------------------------------------------------------------------------------------------------------------------------------------------------------------------------------------------------------------------------------------------------------------------------------------------------------------------------------------------------------------------------------------------------------------------------------------------------------------------------------------------------------------------------------------------------------------------------------------------------------------------------------------------------------------------------------------------------------------------------------------------------------------------------------------------------------|--------------------------------------------------------------------------------------------------------------------------------------------------------------------------------------------------------------------------------------------------------------------------------------------------------------------------------------------------------------------------------------------------------------------------------------------------------------------------------------------------------------------------------------------------------------------------------------------------------------------------------------------------------------------------------------------------------------------------------------------------------------------------------------------------------------------------------------------------------------------------------------------------------------------------------------------------------------------------------------------------------------------------------------------------------------------------------------------------------------------------------------------------------------------------------------------------------------------------------------------------------------------------------------------------------------------------------------------------------------------------------------------------------------------------------------------------------------------------------------------------------------------------------------------------------------------------------------------------------------------------------------------------------------------------------------------------------------------------------------------------------------------------------------------------------------------------------------------------------------------------------------------------------------------------------------------------------------------------------------------------------------------------------------------------------------------------------------------------------------------------------|-----------------------------------------------------------------------------------------------------------------------------------------------------------------------------------------------------------------------------------------------------------------------------------------------------------------------------------------------------------------------------------------------------------------------------------------------------------------------------------------------------------------------------------------------------------------------------------------------------------------------------------------------------------------------------------------------------------------------------------------------------------------------------------------------------------------------------------------------------------------------------------------------------|----------------------------------------------------------------------------------------------------------------------|--------------------------------------------------------------------------------------------------------------------------------------------------------------------------------------------------------------------------------------------------------------------------------------------------------------------------------------------------------------------------------------------------------------------------------------------------------------------------------------------------------------------------------------------------------------------------------------------------------------------------------------------------------------------------------------------------------------------------------------------------------------------------------------------------------------------------------------------------------------------------------------------------------------------------------------------------------------------------------------------------------------------------------------------------------------------------------------------------------------------------------------------------------------------------------------------------------------------------------------------------------------------------------------------------------------------------------------------------------------------------------------------------------------------------------------------------------------------------------------------------------------------------------------------------------------------------------------------------------------------------------------------------------------------------------------------------------------------------------------------------------------------------------------------------------------------------------------------------------------------------------------------------------------------------------------------------------------------------------------------------------------------------------------------------------------------------------------------------------------------------------|-------------------------------------------------------------------------------------------------------------------------------------------------------------------------------------------------------------------------------------------------------------------------------------------------------------------------------------------------------------------------------------------------------------------------------------------------------------------------------------------------------------------------------------------------------------------------------------------------------------------------------------------------------|---------------------------------|
| 17-18-115-007-0000 | 3054 W WASHINGTON BLVD | Owned by City - | RT-4 | 27 EAST GARFIELD PARK | Unverified | |
| | 211 S BELL AVE | Owned by City - | RM-5 | 27 NEAR WEST SIDE | Unverified | |
| 16-11-131-020-0000 | 417 N RIDGEWAY AVE | Owned by City - | RT-4 | 27 HUMBOLDT PARK | Unverified | |
| 16-11-131-019-0000 | 419 N RIDGEWAY AVE | Owned by City - | RT-4 | 27 HUMBOLDT PARK | Unverified | - |
| 16-11-132-001-0000 | 3659 W FERDINAND ST | Owned by City - | RT-4 | 27 HUMBOLDT PARK | Partially Verified | 10/6/1980 - |
| 16-11-125-019-0000 | 3618 W FRANKLIN BLVD | Owned by City - | RM-5 | 27 HUMBOLDT PARK | Unverified | - |
| 16-11-223-031-0000 | 524 N KEDZIE AVE | Owned by City - | RT-4 | 27 HUMBOLDT PARK | Partially Verified | 9/25/1972 - |
| 16-11-209-020-0000 | 650 N ST LOUIS AVE | Owned by City - | RS-3 | 27 HUMBOLDT PARK | Unverified | |
| 16-11-114-022-0000 | 654 N RIDGEWAY AVE | Owned by City - | RT-4 | 27 HUMBOLDT PARK | Unverified | |
| 16-11-201-038-0000 | 3510 W HURON ST | Owned by City - | RS-3 | 27 HUMBOLDT PARK | Partially Verified | 6/30/1978 - |
| 16-11-201-041-0000 | 3500 W HURON ST | Owned by City - | RS-3 | 27 HUMBOLDT PARK | Partially Verified | 2/1/1982 - |
| 16-11-105-031-0000 | 720 N LAWNDALE AVE | Owned by City - | RT-4 | 27 HUMBOLDT PARK | Unverified | |
| 16-11-201-022-0000 | 742 N ST LOUIS AVE | Owned by City - | RS-3 | 27 HUMBOLDT PARK | Partially Verified | 8/18/1977 - |
| 16-11-105-005-0000 | 3713 W CHICAGO AVE | Owned by City - | B3-2 | 27 HUMBOLDT PARK | Verified | 7/2/2014 - |
| 16-11-201-044-0000 | 3511 W CHICAGO AVE | Owned by City - | B3-1 | 27 HUMBOLDT PARK | Verified | 8/1/2002 - |
| 16-11-124-027-0000 | 554 N MONTICELLO AVE | Owned by City - | RT-4 | 27 HUMBOLDT PARK | Unverified | |
| 16-11-116-018-0000 | 3658 W OHIO ST | Owned by City - | RT-4 | 27 HUMBOLDT PARK | Partially Verified | 6/7/1979 - |
| 16-11-211-022-0000 | 3418 W OHIO ST | Owned by City - | RS-3 | 27 HUMBOLDT PARK | Partially Verified | 10/2/1986 - |
| 16-11-113-023-0000 | 619 N AVERS AVE | Owned by City - | RS-3 | 27 HUMBOLDT PARK | Partially Verified | 6/12/1984 - |
| 16-11-114-011-0000 | 625 N HAMLIN AVE | Owned by City - | RT-4 | 27 HUMBOLDT PARK | Unverified | _ |
| 16-12-111-011-0000 | 428 N WHIPPLE ST | Owned by City - | C1-2 | 27 HUMBOLDT PARK | Unverified | _ |
| 17-17-102-008-0000 | 1431 W MADISON ST | Owned by City Y | C2-2 | 27 NEAR WEST SIDE | Partially Verified | _ |
| 17-17-102-007-0000 | 1447 W MADISON ST | Owned by City Y | C2-2 | 27 NEAR WEST SIDE | Partially Verified | - |
| 17-17-102-029-0000 | 1446 W MONROE ST | Owned by City Y | C2-2 | 27 NEAR WEST SIDE | Partially Verified | |
| 16-12-421-064-0000 | 2755 W WASHINGTON BLVD | Owned by City - | RT-4 | 27 EAST GARFIELD PARK | Verified | 3/4/1999 - |
| 16-02-329-005-0000 | 847 N HAMLIN AVE | Owned by City - | RS-3 | 27 HUMBOLDT PARK | Unverified | _ |
| 16-02-330-044-0000 | 3700 W CHICAGO AVE | Owned by City - | B3-2 | 27 HUMBOLDT PARK | Unverified | _ |
| 16-02-425-014-0000 | 3343 W IOWA ST | Owned by City - | RS-3 | 27 HUMBOLDT PARK | Unverified | _ |
| 16-02-420-038-0000 | 3522 W CHICAGO AVE | Owned by City - | B3-1 | 27 HUMBOLDT PARK | Verified | 3/9/2001 - |
| 17-07-323-026-0000 | 2054 W WASHINGTON BLVD | Owned by City - | RT-4 | 27 NEAR WEST SIDE | Unverified | - |
| 16-02-306-038-0000 | 1130 N MONTICELLO AVE | Owned by City - | RS-3 | 27 HUMBOLDT PARK | Unverified | _ |
| 16-02-313-037-0000 | 1020 N RIDGEWAY AVE | Owned by City - | RS-3 | 27 HUMBOLDT PARK | Unverified | _ |
| 16-12-326-058-0000 | 2957 W WASHINGTON BLVD | Owned by City - | RT-4 | 27 EAST GARFIELD PARK | Partially Verified | _ |
| 16-13-201-006-0000 | 2627 W MADISON ST | Owned by City - | RM-5 | 27 EAST GARFIELD PARK | Unverified | _ |
| 16-13-201-012-0000 | 2630 W MONROE ST | Owned by City - | RM-5 | 27 EAST GARFIELD PARK | Unverified | - |
| 16-13-201-013-0000 | 2628 W MONROE ST | Owned by City - | RM-5 | 27 EAST GARFIELD PARK | Unverified | |
| 16-12-427-019-0000 | 2523 W WARREN BLVD | Owned by City - | RT-4 | 27 NEAR WEST SIDE | Unverified | _ |
| 16-13-201-017-0000 | 2620 W MONROE ST | Owned by City - | RM-5 | 27 EAST GARFIELD PARK | Unverified | |
| 16-13-201-019-0000 | 2606 W MONROE ST | Owned by City - | RM-5 | 27 EAST GARFIELD PARK | Unverified | |
| 16-12-320-001-0000 | 133 N ALBANY AVE | Owned by City - | M1-2 | 27 EAST GARFIELD PARK | Partially Verified | 5/6/1999 - |
| 16-12-320-005-0000 | 3041 W LAKE ST | Owned by City - | M1-2 | 27 EAST GARFIELD PARK | Verified | 1/6/1999 - |
| 16-13-104-005-0000 | 33 S SACRAMENTO BLVD | Owned by City - | RT-4 | 27 EAST GARFIELD PARK | Unverified | 1,0,1555 |
| 16-13-203-005-0000 | 2445 W MADISON ST | Owned by City - | B3-3 | 27 NEAR WEST SIDE | Unverified | |
| 16-12-419-008-0000 | 2561 W MAYPOLE AVE | Owned by City - | M1-1 | 27 NEAR WEST SIDE | Unverified | |
| 16-13-209-008-0000 | 2643 W WILCOX ST | Owned by City - | M1-2 | 27 EAST GARFIELD PARK | Unverified | |
| 16-13-123-031-0000 | 2840 W VAN BUREN ST | Owned by City - | C1-3 | 27 EAST GARFIELD PARK | Verified | 10/11/1991 - |
| 16-13-209-035-0000 | 2618 W ADAMS ST | | M1-2 | 27 EAST GARFIELD PARK | Unverified | 10/11/1991 |
| | 220 N ALBANY AVE | Owned by City - Owned by City - | RT-4 | 27 EAST GARFIELD PARK | Unverified | |
| 16-12-312-029-0000 16-13-132-027-0000 | 2822 W HARRISON ST | Owned by City - | C1-2 | 27 EAST GARFIELD PARK 27 EAST GARFIELD PARK | Unverified | - |
| | | | | | | |
| 16-12-416-029-0000 16-12-416-030-0000 | 2560 W MAYPOLE AVE 2558 W MAYPOLE AVE | | PMD 4 PMD 4 | 27 NEAR WEST SIDE 27 NEAR WEST SIDE | Unverified | 8/27/1976 - |
| | | Owned by City - | | | Partially Verified | 8/27/1970 - |
| 16-12-416-031-0000 | 2556 W MAYPOLE AVE | Owned by City - | PMD 4 | 27 NEAR WEST SIDE | Unverified | - |
| 16-12-416-014-0000 | 2531 W LAKE ST | Owned by City - | PMD 4 | 27 NEAR WEST SIDE | Unverified | - |
| 16-12-416-021-0000 | 2511 W LAKE ST | Owned by city | PMD 4 | 27 NEAR WEST SIDE | Unverified | - |
| 16-12-416-022-0000 | 2509 W LAKE ST | Owned by City - | PMD 4 | 27 NEAR WEST SIDE | Unverified | - |
| 16-12-329-039-0000 | 3016 W MADISON ST | Owned by City - | B3-2 | 27 EAST GARFIELD PARK | Unverified | |
| 16-12-331-035-0000 | 2830 W MADISON ST | Owned by City - | C1-2 | 27 EAST GARFIELD PARK | Unverified | - |
| 16-13-216-010-0000 | 2735 W JACKSON BLVD | Owned by City - | RT-4 | 27 EAST GARFIELD PARK | Partially Verified | 6/11/1980 - |
| 16-11-124-040-0000 | 518 N MONTICELLO AVE | Owned by City - | RT-4 | 27 HUMBOLDT PARK | Unverified | |
| 16-11-131-016-0000 | 427 N RIDGEWAY AVE | Owned by City - | RT-4 | 27 HUMBOLDT PARK | Verified | 3/2/2001 - |
| 16-11-216-010-0000 | 519 N CENTRAL PARK AVE | Owned by City - | RT-4 | 27 HUMBOLDT PARK | Unverified | - |
| 16-11-225-004-0000 | 3501 W FRANKLIN BLVD | Owned by City - | RM-5 | 27 HUMBOLDT PARK | Unverified | |
| 16-11-226-001-0000 | 3459 W FRANKLIN BLVD | Owned by City - | RM-5 | 27 HUMBOLDT PARK | Unverified | |
| 16-12-416-041-0000 | 2528 W MAYPOLE AVE | Owned by City - | PMD 4 | 27 NEAR WEST SIDE | Unverified | |
| 17-18-101-022-0000 | 12 S LEAVITT ST | Owned by City - | B3-3 | 27 NEAR WEST SIDE | Unverified | - |
| 16-12-317-008-0000 | 3139 W LAKE ST | Owned by City - | C3-1 | 27 EAST GARFIELD PARK | | |
| 17-18-107-008-0000 | 2245 W MONROE ST | | | | Unverified | |
| | | Owned by City - | RM-5 | 27 NEAR WEST SIDE | Unverified | - |
| 17-18-107-010-0000 | 2241 W MONROE ST | Owned by City - | RM-5 | 27 NEAR WEST SIDE 27 NEAR WEST SIDE | Unverified Unverified | - |
| 17-18-107-027-0000 | 2241 W MONROE ST 2244 W ADAMS ST | Owned by City - Owned by City - | RM-5 RM-5 | 27 NEAR WEST SIDE 27 NEAR WEST SIDE 27 NEAR WEST SIDE | Unverified Unverified Verified | 7/18/1974 - |
| 17-18-107-027-0000 16-11-210-006-0000 | 2241 W MONROE ST 2244 W ADAMS ST 641 N ST LOUIS AVE | Owned by City - Owned by City - Owned by City - | RM-5 RM-5 RS-3 | 27 NEAR WEST SIDE 27 NEAR WEST SIDE 27 NEAR WEST SIDE 27 HUMBOLDT PARK | Unverified Unverified Verified Verified | 7/18/1974 - 8/11/2003 - |
| 17-18-107-027-0000 16-11-210-006-0000 16-11-124-020-0000 | 2241 W MONROE ST 2244 W ADAMS ST 641 N ST LOUIS AVE 515 N LAWNDALE AVE | Owned by City - Owned by City - Owned by City - Owned by City - | RM-5 RM-5 RS-3 RT-4 | 27 NEAR WEST SIDE 27 NEAR WEST SIDE 27 NEAR WEST SIDE 27 HUMBOLDT PARK 27 HUMBOLDT PARK | Unverified Unverified Verified Verified Unverified | |
| 17-18-107-027-0000 16-11-210-006-0000 16-11-124-020-0000 16-11-131-038-0000 | 2241 W MONROE ST 2244 W ADAMS ST 641 N ST LOUIS AVE 515 N LAWNDALE AVE 430 N LAWNDALE AVE | Owned by City - | RM-5 RM-5 RS-3 RT-4 RT-4 | 27 NEAR WEST SIDE 27 NEAR WEST SIDE 27 NEAR WEST SIDE 27 HUMBOLDT PARK 27 HUMBOLDT PARK 27 HUMBOLDT PARK | Unverified Unverified Verified Verified Unverified Unverified | |
| 17-18-107-027-0000 16-11-210-006-0000 16-11-124-020-0000 16-11-131-038-0000 16-11-131-033-0000 | 2241 W MONROE ST 2244 W ADAMS ST 641 N ST LOUIS AVE 515 N LAWNDALE AVE 430 N LAWNDALE AVE 444 N LAWNDALE AVE | Owned by City - | RM-5 RM-5 RS-3 RT-4 RT-4 RT-4 | 27 NEAR WEST SIDE 27 NEAR WEST SIDE 27 NEAR WEST SIDE 27 HUMBOLDT PARK | Unverified Unverified Verified Verified Unverified Unverified Unverified | 8/11/2003 - - |
| 17-18-107-027-0000 16-11-210-006-0000 16-11-124-020-0000 16-11-131-038-0000 16-11-131-038-0000 16-11-124-016-0000 | 2241 W MONROE ST 2244 W ADAMS ST 641 N ST LOUIS AVE 515 N LAWNDALE AVE 430 N LAWNDALE AVE 444 N LAWNDALE AVE 525 N LAWNDALE AVE | Owned by City - | RM-5 RM-5 RS-3 RT-4 RT-4 RT-4 | 27 NEAR WEST SIDE 27 NEAR WEST SIDE 27 NEAR WEST SIDE 27 HUMBOLDT PARK | Unverified Unverified Verified Verified Unverified Unverified Unverified Partially Verified | 8/11/2003 - 9/26/1973 - |
| 17-18-107-027-0000 16-11-210-006-0000 16-11-124-020-0000 16-11-131-038-0000 16-11-131-038-0000 16-11-124-016-0000 16-11-121-001-0000 | 2241 W MONROE ST 2244 W ADAMS ST 641 N ST LOUIS AVE 515 N LAWNDALE AVE 430 N LAWNDALE AVE 444 N LAWNDALE AVE 525 N LAWNDALE AVE 555 N AVERS AVE | Owned by City | RM-5 RM-5 RS-3 RT-4 RT-4 RT-4 RT-4 RS-3 | 27 NEAR WEST SIDE 27 NEAR WEST SIDE 27 NEAR WEST SIDE 27 HUMBOLDT PARK | Unverified Unverified Verified Verified Unverified Unverified Unverified Partially Verified Partially Verified | 8/11/2003 - - |
| 17-18-107-027-0000 16-11-210-006-0000 16-11-124-020-0000 16-11-131-038-0000 16-11-131-038-0000 16-11-124-016-00000 16-11-121-001-00000 16-11-103-032-0000 | 2241 W MONROE ST 2244 W ADAMS ST 641 N ST LOUIS AVE 515 N LAWNDALE AVE 430 N LAWNDALE AVE 444 N LAWNDALE AVE 525 N LAWNDALE AVE 555 N LAWNDALE AVE 575 N LAWNDALE AVE 575 N AVERS AVE 575 N AVERS AVE 575 N AVERS AVE | Owned by City - | RM-5 RM-5 RS-3 RT-4 RT-4 RT-4 RT-4 RS-3 RT-4 | 27 NEAR WEST SIDE 27 NEAR WEST SIDE 27 NEAR WEST SIDE 27 HUMBOLDT PARK | Unverified Unverified Verified Verified Unverified Unverified Unverified Partially Verified Partially Verified Unverified | 8/11/2003 - 9/26/1973 - |
| 17-18-107-027-0000 16-11-210-006-0000 16-11-124-020-0000 16-11-131-038-0000 16-11-131-033-0000 16-11-124-016-0000 16-11-121-001-0000 16-11-103-032-0000 16-11-103-032-0000 | 2241 W MONROE ST 2244 W ADAMS ST 641 N ST LOUIS AVE 515 N LAWNDALE AVE 430 N LAWNDALE AVE 444 N LAWNDALE AVE 525 N LAWNDALE AVE 525 N AVERS AVE 714 N HAMLIN AVE 740 N HAMLIN AVE | Owned by City | RM-5 RM-5 RS-3 RT-4 RT-4 RT-4 RT-4 RS-3 RT-4 | 27 NEAR WEST SIDE 27 NEAR WEST SIDE 27 NEAR WEST SIDE 27 HUMBOLDT PARK | Unverified Unverified Verified Verified Unverified Unverified Unverified Partially Verified Partially Verified Unverified Unverified Unverified Unverified Unverified | 8/11/2003 - 9/26/1973 - |
| 17-18-107-027-0000 16-11-210-006-0000 16-11-124-020-0000 16-11-131-038-0000 16-11-131-038-0000 16-11-131-038-0000 16-11-121-001-0000 16-11-103-032-0000 16-11-103-032-0000 16-11-102-005-0000 | 2241 W MONROE ST 2244 W ADAMS ST 641 N ST LOUIS AVE 515 N LAWNDALE AVE 430 N LAWNDALE AVE 444 N LAWNDALE AVE 525 N LAWNDALE AVE 525 N LAWNDALE AVE 525 N AVERS AVE 714 N HAMLIN AVE 3825 W CHICAGO AVE | Owned by City | RM-5 RM-5 RS-3 RT-4 RT-4 RT-4 RS-3 RT-4 RT-4 RT-4 | 27 NEAR WEST SIDE 27 NEAR WEST SIDE 27 NEAR WEST SIDE 27 HUMBOLDT PARK | Unverified Unverified Verified Verified Verified Unverified Unverified Unverified Unverified Partially Verified Partially Verified Unverified Unverified Unverified Unverified | 8/11/2003 |
| 17-18-107-027-0000 16-11-210-006-0000 16-11-124-020-0000 16-11-131-038-0000 16-11-131-038-0000 16-11-124-016-0000 16-11-121-001-0000 16-11-103-032-0000 16-11-103-023-0000 16-11-103-005-0000 16-11-217-013-0000 | 2241 W MONROE ST 2244 W ADAMS ST 641 N ST LOUIS AVE 515 N LAWNDALE AVE 430 N LAWNDALE AVE 444 N LAWNDALE AVE 525 N LAWNDALE AVE 525 N LAWNDALE AVE 540 N LAWNDALE AVE 540 N AVERS AVE 740 N HAMLIN AVE 3825 W CHICAGO AVE 548 N ST LOUIS AVE | Owned by City - | RM-5 RM-5 RS-3 RT-4 RT-4 RT-4 RS-3 RT-4 B3-2 RT-4 | 27 NEAR WEST SIDE 27 NEAR WEST SIDE 27 NEAR WEST SIDE 27 HUMBOLDT PARK | Unverified Unverified Verified Verified Unverified Unverified Unverified Unverified Partially Verified Unverified Unverified Unverified Unverified Unverified Partially Verified Partially Verified | 8/11/2003 9/26/1973 - 8/24/1979 |
| 17-18-107-027-0000 16-11-210-000-00000 16-11-124-020-0000 16-11-131-038-0000 16-11-131-033-0000 16-11-124-016-0000 16-11-121-001-0000 16-11-103-032-0000 16-11-103-032-0000 16-11-103-012-005-0000 16-11-1218-001-0000 | 2241 W MONROE ST 2244 W ADAMS ST 641 N ST LOUIS AVE 515 N LAWNDALE AVE 430 N LAWNDALE AVE 444 N LAWNDALE AVE 525 N LAWNDALE AVE 525 N AVERS AVE 744 N HAMLIN AVE 740 N HAMLIN AVE 3825 W CHICAGO AVE 548 N ST LOUIS AVE 545 N ST LOUIS AVE | Owned by City | RM-5 RM-5 RS-3 RT-4 RT-4 RT-4 RT-4 RS-3 RT-4 B3-2 RT-4 | 27 NEAR WEST SIDE 27 NEAR WEST SIDE 27 NEAR WEST SIDE 27 HUMBOLDT PARK | Unverified Unverified Verified Verified Unverified Unverified Unverified Partially Verified Unverified Unverified Unverified Unverified Unverified Unverified Partially Verified Partially Verified Partially Verified | 8/11/2003 |
| 17-18-107-027-0000 16-11-210-006-0000 16-11-1214-020-0000 16-11-131-038-0000 16-11-131-038-0000 16-11-131-038-0000 16-11-121-001-0000 16-11-103-032-0000 16-11-103-032-0000 16-11-102-005-0000 16-11-11-1218-001-0000 16-11-11-118-001-0000 16-11-11-118-001-0000 | 2241 W MONROE ST 2244 W ADAMS ST 641 N ST LOUIS AVE 515 N LAWNDALE AVE 430 N LAWNDALE AVE 444 N LAWNDALE AVE 525 N LAWNDALE AVE 525 N LAWNDALE AVE 555 N AVERS AVE 714 N HAMLIN AVE 740 N HAMLIN AVE 3825 W CHICAGO AVE 548 N ST LOUIS AVE 545 N ST LOUIS AVE 3650 W OHIO ST | Owned by City | RM-5 RM-5 RS-3 RT-4 RT-4 RT-4 RS-3 RT-4 RT-4 B3-2 RT-4 RT-4 RT-4 | 27 NEAR WEST SIDE 27 NEAR WEST SIDE 27 NEAR WEST SIDE 27 HUMBOLDT PARK | Unverified Unverified Verified Verified Verified Unverified | 8/11/2003 9/26/1973 - 8/24/1979 |
| 17-18-107-027-0000 16-11-210-006-0000 16-11-131-038-0000 16-11-131-038-0000 16-11-131-038-0000 16-11-124-016-0000 16-11-124-010-0000 16-11-103-032-0000 16-11-103-023-0000 16-11-218-001-0000 16-11-218-001-0000 16-11-218-001-0000 16-11-113-036-0000 | 2241 W MONROE ST 2244 W ADAMS ST 641 N ST LOUIS AVE 515 N LAWNDALE AVE 430 N LAWNDALE AVE 444 N LAWNDALE AVE 525 N LAWNDALE AVE 525 N LAWNDALE AVE 525 N LAWNDALE AVE 544 N AWRLIN AVE 740 N HAMLIN AVE 545 N ST LOUIS AVE 545 N ST LOUIS AVE 5460 W OHIO ST 616 N HAMLIN AVE | Owned by City | RM-5 RM-5 RS-3 RT-4 RT-4 RT-4 RS-3 RT-4 B3-2 RT-4 RT-4 RT-4 | 27 NEAR WEST SIDE 27 NEAR WEST SIDE 27 NEAR WEST SIDE 27 HUMBOLDT PARK | Unverified Unverified Verified Verified Unverified Unverified Unverified Unverified Unverified Partially Verified Unverified Unverified Unverified Unverified Partially Verified Partially Verified Verified Unverified Unverified Unverified Unverified Unverified | 8/11/2003 9/26/1973 - 8/24/1979 |
| 17-18-107-027-0000 16-11-210-006-0000 16-11-124-020-0000 16-11-131-038-0000 16-11-131-033-0000 16-11-124-016-0000 16-11-103-032-0000 16-11-103-032-0000 16-11-103-032-0000 16-11-217-013-0000 16-11-217-013-0000 16-11-218-001-0000 16-11-116-022-0000 16-11-113-036-0000 16-11-113-036-0000 16-11-111-014-0000 | 2241 W MONROE ST 2244 W ADAMS ST 641 N ST LOUIS AVE 515 N LAWNDALE AVE 430 N LAWNDALE AVE 441 N LAWNDALE AVE 525 N LAWNDALE AVE 525 N AVERS AVE 741 N HAMLIN AVE 740 N HAMLIN AVE 3825 W CHICAGO AVE 548 N ST LOUIS AVE 545 N ST LOUIS AVE 565 N V OHIO ST 616 N HAMLIN AVE 426 N WHIPPLE ST | Owned by City | RM-5 RM-5 RS-3 RT-4 RT-4 RT-4 RS-3 RT-4 RT-4 B3-2 RT-4 RT-4 RT-4 RT-4 | 27 NEAR WEST SIDE 27 NEAR WEST SIDE 27 NEAR WEST SIDE 27 HUMBOLDT PARK | Unverified Unverified Verified Verified Unverified | 8/11/2003 9/26/1973 - 8/24/1979 |
| 17-18-107-027-0000 16-11-124-000000 16-11-124-000000 16-11-131-038-0000 16-11-131-038-0000 16-11-131-038-0000 16-11-121-001-0000 16-11-103-032-0000 16-11-103-032-0000 16-11-102-005-0000 16-11-101-0000 16-11-11-101-0000 16-11-11-11-11-11-11-11-11-11-11-11-11-1 | 2241 W MONROE ST 2244 W ADAMS ST 641 N ST LOUIS AVE 515 N LAWNDALE AVE 430 N LAWNDALE AVE 444 N LAWNDALE AVE 525 N LAWNDALE AVE 525 N LAWNDALE AVE 555 N AVERS AVE 714 N HAMLIN AVE 740 N HAMLIN AVE 3825 W CHICAGO AVE 548 N ST LOUIS AVE 3650 W OHIO ST 616 N HAMLIN AVE 26 N WHIPPLE ST 2824 W PHILTON ST | Owned by City | RM-5 RM-5 RF-3 RT-4 RT-4 RT-4 RT-4 RT-4 B3-2 RT-4 RT-4 RT-4 RT-4 RT-4 RT-4 | 27 NEAR WEST SIDE 27 NEAR WEST SIDE 27 NEAR WEST SIDE 27 HUMBOLDT PARK | Unverified Unverified Verified Verified Verified Unverified | 8/11/2003 |
| 17-18-107-027-0000 16-11-210-006-0000 16-11-124-020-0000 16-11-131-038-0000 16-11-131-038-0000 16-11-124-016-0000 16-11-124-016-0000 16-11-103-032-0000 16-11-103-023-0000 16-11-218-001-00000 16-11-218-001-00000 16-11-218-001-00000 16-11-218-001-00000 16-11-113-036-00000 16-11-113-036-00000 16-11-117-018-0000000000000000000000000000 | 2241 W MONROE ST 2244 W ADAMS ST 641 N ST LOUIS AVE 515 N LAWNDALE AVE 430 N LAWNDALE AVE 440 N LAWNDALE AVE 525 N LAWNDALE AVE 525 N LAWNDALE AVE 525 N AVERS AVE 740 N HAMLIN AVE 3825 W CHICAGO AVE 548 N ST LOUIS AVE 545 N ST LOUIS AVE 545 N ST LOUIS AVE 546 N ST LOUIS AVE 547 N ST LOUIS AVE 548 N ST LOUIS AVE 548 N ST LOUIS AVE 548 N ST LOUIS AVE 549 N ST LOUIS AVE 549 N ST LOUIS AVE 549 N ST LOUIS AVE 5410 N ST LOUIS AVE | Owned by City | RM-5 RM-5 RS-3 RT-4 RT-4 RT-4 RT-4 RT-4 RT-4 RT-4 RT-4 | 27 NEAR WEST SIDE 27 NEAR WEST SIDE 27 NEAR WEST SIDE 27 HUMBOLDT PARK 27 | Unverified Unverified Verified Verified Unverified Partially Verified Partially Verified Verified Unverified | 8/11/2003 9/26/1973 - 8/24/1979 |
| 17-18-107-027-0000 16-11-210-000-00000 16-11-124-020-0000 16-11-131-038-0000 16-11-131-033-0000 16-11-124-016-0000 16-11-103-032-0000 16-11-103-032-0000 16-11-103-032-0000 16-11-217-013-0000 16-11-217-013-0000 16-11-218-001-0000 16-11-116-022-0000 16-11-113-036-0000 16-12-111-014-0000 16-12-111-014-0000 16-12-111-014-0000 16-12-111-014-0000 16-12-111-014-0000 17-17-102-020-0000 17-17-102-026-0000 | 2241 W MONROE ST 2244 W ADAMS ST 641 N ST LOUIS AVE 515 N LAWNDALE AVE 430 N LAWNDALE AVE 441 N LAWNDALE AVE 525 N LAWNDALE AVE 525 N AVERS AVE 741 N HAMLIN AVE 740 N HAMLIN AVE 3825 W CHICAGO AVE 548 N ST LOUIS AVE 545 N ST LOUIS AVE 5650 W OHIO ST 616 N HAMLIN AVE 426 N WHIPPLE ST 2824 W FULTON ST 17 S LAFLIN ST 1456 W MONROE ST | Owned by City | RM-5 RM-5 RS-3 RT-4 RT-4 RT-4 RT-4 RT-4 RT-4 RT-4 RT-4 | 27 NEAR WEST SIDE 27 NEAR WEST SIDE 27 NEAR WEST SIDE 27 NEAR WEST SIDE 27 HUMBOLDT PARK 28 HUMBOLDT PARK 29 HUMBOLDT PARK 21 HUMBOLDT PARK 21 HUMBOLDT PARK 22 HUMBOLDT PARK 23 HUMBOLDT PARK 24 HUMBOLDT PARK 25 HUMBOLDT PARK 26 HUMBOLDT PARK 27 HUMBOLDT PARK 27 HUMBOLDT PARK 28 HUMBOLDT PARK 29 HUMBOLDT PARK 21 HUMBOLDT PARK 21 HUMBOLDT PARK 21 HUMBOLDT PARK 22 HUMBOLDT PARK 23 HUMBOLDT PARK 24 HUMBOLDT PARK 25 HUMBOLDT PARK 26 HUMBOLDT PARK 27 | Unverified Unverified Verified Verified Verified Unverified Partially Verified Partially Verified | 8/11/2003 |
| 17-18-107-027-0000 16-11-124-020-0000 16-11-124-020-0000 16-11-131-038-0000 16-11-131-038-0000 16-11-131-038-0000 16-11-121-001-0000 16-11-103-032-0000 16-11-103-032-0000 16-11-102-005-0000 16-11-101-0000 16-11-11-101-0000 16-11-11-11-101-0000 16-11-11-11-101-0000 16-11-11-11-00000 16-11-11-11-00000 16-11-11-11-000000 16-11-11-11-00000 16-11-11-11-000000 17-17-102-0000000 17-17-102-020-00000 17-17-102-026-00000 17-17-102-045-00000 | 2241 W MONROE ST 2244 W ADAMS ST 641 N ST LOUIS AVE 515 N LAWNDALE AVE 430 N LAWNDALE AVE 444 N LAWNDALE AVE 525 N LAWNDALE AVE 525 N LAWNDALE AVE 525 N AVEN AVE 740 N HAMLIN AVE 740 N HAMLIN AVE 545 N ST LOUIS AVE 545 N ST LOUIS AVE 546 N ST LOUIS AVE 426 N WHIPPLE ST 2824 W FULTON ST 175 LAFLIN ST 1456 W MONROE ST 1426 W MONROE ST | Owned by City - | RM-5 RM-5 RS-3 RT-4 RT-4 RT-4 RT-4 RT-4 RT-4 RT-4 RT-4 | 27 NEAR WEST SIDE 27 NEAR WEST SIDE 27 NEAR WEST SIDE 27 HUMBOLDT PARK 27 NEAR WEST SIDE 27 NEAR WEST SIDE 27 NEAR WEST SIDE | Unverified Unverified Verified Verified Verified Unverified Partially Verified Unverified Unverified Unverified Unverified Unverified Unverified Partially Verified Partially Verified Partially Verified Partially Verified | 8/11/2003 |
| 17-18-107-027-0000 16-11-210-006-0000 16-11-124-020-0000 16-11-131-038-0000 16-11-131-038-0000 16-11-121-001-0000 16-11-121-001-0000 16-11-103-032-0000 16-11-103-032-0000 16-11-103-005-0000 16-11-103-005-0000 16-11-218-001-0000 16-11-218-001-0000 16-11-218-001-0000 16-11-110-022-00000 16-11-110-102-00000 17-17-102-040-00000 17-17-102-045-00000 17-17-102-045-00000 17-17-102-045-00000 17-17-102-045-00000 17-17-102-045-00000 17-17-102-045-00000 | 2241 W MONROE ST 2244 W ADAMS ST 641 N ST LOUIS AVE 515 N LAWNDALE AVE 430 N LAWNDALE AVE 443 N LAWNDALE AVE 525 N LAWNDALE AVE 525 N LAWNDALE AVE 535 N AVERS AVE 740 N HAMLIN AVE 3825 W CHICAGO AVE 548 N ST LOUIS AVE 545 N ST LOUIS AVE 546 N ST LOUIS AVE 547 N ST LOUIS AVE 548 N ST LOUIS AVE 548 N ST LOUIS AVE 548 N ST LOUIS AVE 549 N ST LOUIS AVE 549 N ST LOUIS AVE 5410 N ST LOUIS AVE 545 N ST LOUIS AVE 546 N WHIPPLE ST 1828 W W FULTON ST 175 LAFLIN ST 1456 W MONROE ST 1426 W MONROE ST 1424 W MONROE ST | Owned by City | RM-5 RM-5 RS-3 RT-4 RT-4 RT-4 RT-4 RT-4 RT-4 RT-4 RT-4 | 27 NEAR WEST SIDE 27 NEAR WEST SIDE 27 NEAR WEST SIDE 27 HUMBOLDT PARK 27 NEAR WEST SIDE | Unverified Unverified Verified Verified Unverified Partially Verified Partially Verified Partially Verified Unverified Unverified Unverified Unverified Partially Verified Partially Verified Partially Verified Partially Verified Partially Verified | 8/11/2003 |
| 17-18-107-027-0000 16-11-210-000-00000 16-11-124-020-0000 16-11-131-038-0000 16-11-131-038-0000 16-11-131-030-0000 16-11-121-001-0000 16-11-103-032-0000 16-11-103-032-0000 16-11-103-032-0000 16-11-1103-032-0000 16-11-116-005-0000 16-11-116-022-0000 16-11-116-022-0000 16-11-111-014-0000 16-12-07-0000 17-17-102-045-0000 17-17-102-045-0000 17-17-102-045-0000 17-17-102-045-0000 17-17-102-045-0000 17-17-102-045-0000 17-17-102-045-0000 17-17-102-045-0000 17-17-102-045-0000 | 2241 W MONROE ST 2244 W ADAMS ST 641 N ST LOUIS AVE 515 N LAWNDALE AVE 430 N LAWNDALE AVE 444 N LAWNDALE AVE 525 N LAWNDALE AVE 525 N AVERS AVE 744 N HAMLIN AVE 740 N HAMLIN AVE 3825 W CHICAGO AVE 548 N ST LOUIS AVE 545 N ST LOUIS AVE 5650 W OHIO ST 616 N HAMLIN AVE 426 N WHIPPLE ST 2824 W FULTON ST 175 LAFLIN ST 1426 W MONROE ST 1426 W MONROE ST 1424 W MONROE ST 195 LAFLIN ST | Owned by City | RM-5 RM-5 RS-3 RT-4 RT-4 RT-4 RT-4 RT-4 RT-4 RT-4 RT-4 | 27 NEAR WEST SIDE 27 NEAR WEST SIDE 27 NEAR WEST SIDE 27 NEAR WEST SIDE 27 HUMBOLDT PARK 28 HUMBOLDT PARK 29 HUMBOLDT PARK 21 HUMBOLDT PARK 21 HUMBOLDT PARK 22 NEAR WEST SIDE 27 NEAR WEST SIDE | Unverified Unverified Verified Verified Verified Unverified Partially Verified | 8/11/2003 |
| 17-18-107-027-0000 16-11-121-0000-00000 16-11-121-00000 16-11-131-038-0000 16-11-131-038-0000 16-11-131-038-0000 16-11-131-038-0000 16-11-121-001-0000 16-11-103-032-0000 16-11-103-003-0000 16-11-102-005-0000 16-11-1108-001-0000 16-11-1108-001-0000 16-11-1108-001-0000 16-11-1108-001-0000 16-11-1108-001-0000 16-11-1108-00000 16-11-1108-00000 17-17-102-000000 17-17-102-000000 17-17-102-046-0000 17-17-102-046-0000 17-17-102-021-0000 16-02-329-046-0000 | 2241 W MONROE ST 2244 W ADAMS ST 641 N ST LOUIS AVE 515 N LAWNDALE AVE 430 N LAWNDALE AVE 443 N LAWNDALE AVE 525 N LAWNDALE AVE 525 N AVERS AVE 714 N HAMLIN AVE 740 N HAMLIN AVE 545 N ST LOUIS AVE 545 N ST LOUIS AVE 546 N ST LOUIS AVE 267 N WHIPPLE ST 2824 W FULTON ST 175 LAFLIN ST 1456 W MONROE ST 1426 W MONROE ST 1426 LAFLIN ST 195 LAFLIN ST 196 LAFLIN ST 197 LAFLIN ST 1456 W MONROE ST 1426 W MONROE ST 1426 HAMLIN AVE 835 N HAMLIN AVE | Owned by City - Owned by City Y | RM-5 RM-5 RS-3 RT-4 RT-4 RT-4 RT-4 RT-4 RT-4 RT-4 RT-4 | 27 NEAR WEST SIDE 27 NEAR WEST SIDE 27 NEAR WEST SIDE 27 HUMBOLDT PARK 27 NEAR WEST SIDE | Unverified Unverified Verified Verified Verified Unverified Partially Verified Partially Verified Unverified Unverified Unverified Unverified Unverified Partially Verified Partially Verified Partially Verified Partially Verified Partially Verified Unverified Unverified Unverified Unverified Unverified Unverified Unverified | 8/11/2003 |
| 17-18-107-027-0000 16-11-210-006-0000 16-11-124-020-0000 16-11-131-038-0000 16-11-131-038-0000 16-11-131-033-0000 16-11-124-016-0000 16-11-103-032-0000 16-11-103-032-0000 16-11-103-005-0000 16-11-103-005-0000 16-11-218-001-0000 16-11-218-001-0000 16-11-116-022-0000 16-11-116-022-0000 16-11-110-0000 16-11-117-102-00000 17-17-102-00000 17-17-102-046-0000 17-17-102-046-0000 17-17-102-041-0000 17-17-102-041-0000 18-02-329-046-0000 16-02-329-046-0000 16-02-329-046-0000 | 2241 W MONROE ST 2244 W ADAMS ST 641 N ST LOUIS AVE 515 N LAWNDALE AVE 430 N LAWNDALE AVE 443 N LAWNDALE AVE 525 N LAWNDALE AVE 525 N LAWNDALE AVE 535 N AVERS AVE 740 N HAMLIN AVE 3825 W CHICAGO AVE 548 N ST LOUIS AVE 545 N ST LOUIS AVE 545 N ST LOUIS AVE 546 N W HIPPLE ST 2824 W FULTON ST 175 LAFLIN ST 1456 W MONROE ST 1426 W MONROE ST 195 LAFLIN ST 1835 N HAMLIN SY 848 N RIOGEWAY AVE | Owned by City | RM-5 RM-5 RS-3 RT-4 RT-4 RT-4 RT-4 RT-4 RT-4 RT-4 RT-4 | 27 NEAR WEST SIDE 27 NEAR WEST SIDE 27 NEAR WEST SIDE 27 HUMBOLDT PARK 27 HEMBOLDT PARK 27 NEAR WEST SIDE | Unverified Unverified Verified Verified Verified Unverified Unverified Unverified Unverified Partially Verified Partially Verified Partially Verified Partially Verified Partially Verified Partially Verified Unverified Unverified Unverified Unverified Partially Verified Unverified Unverified Unverified Unverified Unverified Unverified | 8/11/2003 |
| 17-18-107-027-0000 16-11-210-000-00000 16-11-124-020-0000 16-11-131-038-0000 16-11-131-038-0000 16-11-131-030-0000 16-11-124-016-00000 16-11-103-032-00000 16-11-103-032-00000 16-11-103-032-00000 16-11-217-013-00000 16-11-217-013-00000 16-11-218-001-00000 16-11-116-022-00000 16-11-116-022-00000 16-11-1102-026-00000 17-17-102-026-00000 17-17-102-045-00000 17-17-102-045-00000 17-17-102-021-00000 17-17-102-021-00000 16-02-3329-046-00000 16-02-3329-046-00000 16-02-3330-025-00000 | 2241 W MONROE ST 2244 W ADAMS ST 641 N ST LOUIS AVE 515 N LAWNDALE AVE 430 N LAWNDALE AVE 449 N LAWNDALE AVE 525 N LAWNDALE AVE 525 N LAWNDALE AVE 525 N AVERS AVE 740 N HAMLIN AVE 3825 W CHICAGO AVE 548 N ST LOUIS AVE 545 N ST LOUIS AVE 545 N ST LOUIS AVE 546 N WHIPPLE ST 2824 W FULTON ST 175 LAFLIN ST 1426 W MONROE ST 1426 W MONROE ST 1424 W MONROE ST 195 LAFLIN ST 1835 N HAMLIN AVE 848 N RIDGEWAY AVE 848 N RIDGEWAY AVE 848 N RIDGEWAY AVE 848 N RIDGEWAY AVE | Owned by City | RM-5 RM-5 RF-3 RT-4 RT-4 RT-4 RT-4 RT-4 RT-4 RT-4 RT-4 | 27 NEAR WEST SIDE 27 NEAR WEST SIDE 27 NEAR WEST SIDE 27 NEAR WEST SIDE 27 HUMBOLDT PARK 28 HUMBOLDT PARK 29 HUMBOLDT PARK 21 EAST GARFIELD PARK 21 EAST GARFIELD PARK 21 NEAR WEST SIDE 27 HUMBOLDT PARK | Unverified Unverified Verified Verified Verified Unverified Partially Verified Partially Verified Partially Verified Unverified Unverified Unverified Unverified Unverified Unverified Unverified Unverified Unverified | 8/11/2003 |
| 17-18-107-027-0000 16-11-121-000000000000000000000000000000 | 2241 W MONROE ST 2244 W ADAMS ST 641 N ST LOUIS AVE 515 N LAWNDALE AVE 430 N LAWNDALE AVE 443 N LAWNDALE AVE 525 N LAWNDALE AVE 525 N LAWNDALE AVE 525 N LAWNDALE AVE 525 N LAWNDALE AVE 535 N AVERS AVE 744 N HAMLIN AVE 3425 W CHICAGO AVE 548 N ST LOUIS AVE 545 N ST LOUIS AVE 546 N ST LOUIS AVE 426 N WHIPPLE ST 2824 W FULTON ST 175 LAFLIN ST 1456 W MONROE ST 1424 W MONROE ST 1425 LAFLIN ST 195 LAFLIN ST 195 LAFLIN ST 1835 N HAMLIN AVE 848 N RIGGEWAY AVE 848 N RIGGEWAY AVE 842 N LAWNDALE AVE 2617 W MONROE ST | Owned by City | RM-5 RM-5 RS-3 RT-4 RT-4 RT-4 RT-4 RT-4 RT-4 RT-4 RT-4 | 27 NEAR WEST SIDE 27 NEAR WEST SIDE 27 NEAR WEST SIDE 27 HUMBOLDT PARK 27 HEAR WEST SIDE 27 NEAR STANGARD 27 NEAR S | Unverified Unverified Verified Verified Verified Unverified Partially Verified Partially Verified Partially Verified Unverified Unverified Unverified Unverified Partially Verified Partially Verified Partially Verified Partially Verified Unverified Unverified Unverified Unverified Unverified Unverified Unverified Unverified Verified | 8/11/2003 |
| 17-18-107-027-0000 16-11-121-000000000000000000000000000000 | 2241 W MONROE ST 2244 W ADAMS ST 641 N ST LOUIS AVE 515 N LAWNDALE AVE 430 N LAWNDALE AVE 443 N LAWNDALE AVE 525 N LAWNDALE AVE 525 N AVERS AVE 740 N HAMLIN AVE 3825 W CHICAGO AVE 548 N ST LOUIS AVE 545 N ST LOUIS AVE 545 N ST LOUIS AVE 546 N WHIPPLE ST 2824 W FULTON ST 175 LAFLIN ST 1456 W MONROE ST 1426 W MONROE ST 195 LAFLIN ST 835 N HAMLIN AVE 848 N RIGGEWAY AVE 848 N RIGGEWAY AVE 842 N LAWNDALE AVE 5617 W MONROE ST 195 LAFLIN ST 835 N HAMLIN AVE 848 N RIGGEWAY AVE 842 N LAWNDALE AVE 5617 W MONROE ST 195 LAFLIN ST 835 N HAMLIN AVE 848 N RIGGEWAY AVE 842 N LAWNDALE AVE 5617 W MONROE ST 1817 N ST LOUIS AVE | Owned by City | RM-5 RM-5 RF-3 RT-4 RT-4 RT-4 RT-4 RT-4 RT-4 RT-4 RT-4 | 27 NEAR WEST SIDE 27 NEAR WEST SIDE 27 NEAR WEST SIDE 27 HUMBOLDT PARK 27 NEAR WEST SIDE 27 HUMBOLDT PARK | Unverified Unverified Verified Verified Verified Unverified Unverified Unverified Unverified Unverified Unverified Unverified Unverified Partially Verified Partially Verified Partially Verified Partially Verified Unverified Unverified Unverified Unverified Unverified Partially Verified Partially Verified Partially Verified Partially Verified Unverified | 8/11/2003 |
| 17-18-107-027-000 16-11-210-006-0000 16-11-124-020-0000 16-11-131-038-0000 16-11-131-038-0000 16-11-131-033-0000 16-11-124-016-0000 16-11-103-032-0000 16-11-103-032-0000 16-11-103-032-0000 16-11-103-032-0000 16-11-116-022-0000 16-11-116-022-0000 16-11-113-036-0000 16-11-114-0000 16-12-07-025-0000 17-17-102-026-0000 17-17-102-026-0000 17-17-102-045-0000 17-17-102-045-0000 17-17-102-021-0000 16-02-329-046-0000 16-02-329-047-0000 16-02-329-047-0000 16-02-329-047-0000 16-02-329-047-0000 16-02-329-047-0000 16-02-329-047-0000 16-02-329-047-0000 16-02-329-047-0000 16-02-329-047-0000 16-02-329-047-0000 16-02-329-047-0000 16-02-421-018-0000 16-01-31-205-042-0000 16-01-31-205-042-0000 16-01-31-305-042-0000 | 2241 W MONROE ST 2244 W ADAMS ST 641 N ST LOUIS AVE 515 N LAWNDALE AVE 430 N LAWNDALE AVE 449 N LAWNDALE AVE 525 N LAWNDALE AVE 525 N AVERS AVE 740 N HAMLIN AVE 740 N HAMLIN AVE 3825 W CHICAGO AVE 548 N ST LOUIS AVE 545 N ST LOUIS AVE 545 N ST LOUIS AVE 546 N WHIPPLE ST 2824 W FULTON ST 175 LAFLIN ST 1426 W MONROE ST 1426 W MONROE ST 1424 W MONROE ST 195 LAFLIN ST 1835 N HAMLIN AVE 848 N RIGGEWAY AVE 848 N RIGGEWAY AVE 842 N LAWNDALE AVE 2617 W MONROE ST 1917 N ST LOUIS AVE 842 N LAWNDALE AVE 8417 N ST LOUIS AVE | Owned by City | RM-5 RM-5 RM-5 RM-5 RF-3 RT-4 RT-4 RT-4 RT-4 RT-4 RT-4 RT-4 RT-4 | 27 NEAR WEST SIDE 27 NEAR WEST SIDE 27 NEAR WEST SIDE 27 HUMBOLDT PARK 27 HOMBOLDT PARK 27 NEAR WEST SIDE 27 HUMBOLDT PARK 27 HUMBOLDT PARK 27 HUMBOLDT PARK 27 HUMBOLDT PARK 28 HUMBOLDT PARK 27 HUMBOLDT PARK 28 HUMBOLDT PARK 29 HUMBOLDT PARK 29 HUMBOLDT PARK 29 HUMBOLDT PARK 21 HUMB | Unverified Unverified Verified Verified Verified Unverified Partially Verified Partially Verified Partially Verified Unverified Unverified Unverified Unverified Unverified Unverified Unverified Verified Verified Verified Verified | 8/11/2003 |
| 17-18-107-027-0000 16-11-121-000000000000000000000000000000 | 2241 W MONROE ST 2244 W ADAMS ST 641 N ST LOUIS AVE 515 N LAWNDALE AVE 430 N LAWNDALE AVE 443 N LAWNDALE AVE 525 N LAWNDALE AVE 525 N LAWNDALE AVE 525 N LAWNDALE AVE 535 N AVERS AVE 740 N HAMLIN AVE 3825 W CHICAGO AVE 548 N ST LOUIS AVE 545 N ST LOUIS AVE 546 N ST LOUIS AVE 426 N WHIPPLE ST 12824 W FULTON ST 17 S LAFLIN ST 1426 W MONROE ST 1424 W MONROE ST 1424 W MONROE ST 1425 LAFLIN ST 1835 N HAMLIN AVE 848 N RIGGEWAY AVE 842 N LAWNDALE AVE 2617 W MONROE ST 1817 N ST LOUIS AVE 2852 W VAN BUREN ST 2852 W VAN BUREN ST 2852 W VAN BUREN ST 2854 W HIFTH AVE | Owned by City | RM-5 RM-5 RF-3 RT-4 RT-4 RT-4 RT-4 RT-4 RT-4 RT-4 RT-4 | 27 NEAR WEST SIDE 27 NEAR WEST SIDE 27 NEAR WEST SIDE 27 HUMBOLDT PARK 27 HEAR WEST SIDE 27 NEAR STEID PARK 27 HUMBOLDT PARK 27 HUMBOLDT PARK 27 HUMBOLDT PARK 27 EAST GARFIELD PARK 28 EAST GARFIELD PARK 29 EAST GARFIELD PARK 21 EAST GARFIELD PA | Unverified Unverified Verified Verified Verified Unverified Partially Verified Partially Verified Unverified Unverified Unverified Unverified Unverified Unverified Partially Verified Partially Verified Partially Verified Partially Verified Unverified Verified Verified Verified | 8/11/2003 |
| 17-18-107-027-0000 16-11-121-000000000000000000000000000000 | 2241 W MONROE ST 2244 W ADAMS ST 641 N ST LOUIS AVE 515 N LAWNDALE AVE 430 N LAWNDALE AVE 443 N LAWNDALE AVE 525 N LAWNDALE AVE 525 N LAWNDALE AVE 535 N AVERS AVE 740 N HAMLIN AVE 3825 W CHICAGO AVE 548 N ST LOUIS AVE 545 N ST LOUIS AVE 545 N ST LOUIS AVE 546 N WHIPPLE ST 2824 W FULTON ST 175 LAFLIN ST 1456 W MONROE ST 1426 W MONROE ST 1426 W MONROE ST 195 LAFLIN ST 835 N HAMLIN AVE 842 N LAWNDALE AVE 842 N LAWNDALE AVE 842 N LAWNDALE AVE 841 N ST LOUIS AVE 842 N LAWNDALE AVE 843 N RIOGEWAY AVE 844 N RIOGEWAY AVE 842 N LAWNDALE AVE 2852 W VAN BUREN ST 2861 T LOUIS AVE 2882 W VAN BUREN ST 2881 W FIFTH AVE | Owned by City | RM-5 RM-5 RF-3 RT-4 RT-4 RT-4 RT-4 RT-4 RT-4 RT-4 RT-4 | 27 NEAR WEST SIDE 27 NEAR WEST SIDE 27 NEAR WEST SIDE 27 NEAR WEST SIDE 27 HUMBOLDT PARK 28 HUMBOLDT PARK 29 HUMBOLDT PARK 20 HUMBOLDT PARK 21 HUMBOLDT PARK 21 NEAR WEST SIDE 21 NEAR WEST SIDE 27 NEAR WEST SIDE 27 NEAR WEST SIDE 27 HEAR WEST SIDE 27 HUMBOLDT PARK 28 HUMBOLDT PARK 27 HUMBOLDT PARK 27 HUMBOLDT PARK 27 HUMBOLDT PARK 27 HAST GARFIELD PARK 27 HAST GARFIELD PARK 27 EAST G | Unverified Unverified Verified Verified Verified Unverified Verified Partially Verified Partially Verified Verified Unverified Unverified Unverified Unverified Unverified Verified Verified Verified Verified Verified Verified | 8/11/2003 |
| 17-18-107-027-0000 16-11-121-000000000000000000000000000000 | 2241 W MONROE ST 2244 W ADAMS ST 641 N ST LOUIS AVE 515 N LAWNDALE AVE 430 N LAWNDALE AVE 443 N LAWNDALE AVE 525 N LAWNDALE AVE 525 N LAWNDALE AVE 525 N AVERS AVE 740 N HAMLIN AVE 3825 W CHICAGO AVE 548 N ST LOUIS AVE 545 N ST LOUIS AVE 545 N ST LOUIS AVE 546 N WHIPPLE ST 2824 W FULTON ST 175 LAFLIN ST 1426 W MONROE ST 1426 W MONROE ST 1424 W MONROE ST 195 LAFLIN ST 1835 N HAMLIN AVE 848 N RIGGEWAY AVE 848 N RIGGEWAY AVE 841 N ST LOUIS AVE 852 W VAN BUREN ST 2841 W FUETON ST 195 LAFLIN ST 195 LAFLIN ST 105 LAFLIN S | Owned by City | RM-5 RM-5 RM-5 RM-5 RF-3 RT-4 RT-4 RT-4 RT-4 RT-4 RT-4 RT-4 RT-4 | 27 NEAR WEST SIDE 27 NEAR WEST SIDE 27 NEAR WEST SIDE 27 HUMBOLDT PARK 27 NEAR WEST SIDE 27 HUMBOLDT PARK 27 HUMBOLDT PARK 28 HUMBOLDT PARK 27 HUMBOLDT PARK 28 HUMBOLDT PARK 29 HUMBOLDT PARK 21 HUMBOLDT PARK 27 HUMBOLDT PARK 28 HUMBOLDT PARK 29 HUMBOLDT PARK 21 HUMBOLDT PARK 21 HUMBOLDT PARK 22 HUMBOLDT PARK 23 HUMBOLDT PARK 24 HUMBOLDT PARK 26 HUMBOLDT PARK 27 HUMBOLDT PARK 28 HUMBOLDT PARK 29 HUMBOLDT PARK 21 HUMBOLDT PARK 21 HUMBOLDT PARK 22 HAST GARFIELD PARK 23 HAST GARFIELD PARK 24 HAST GARFIELD PARK 26 HAST GARFIELD PARK 27 HAST GARFIELD PARK 28 HAST GARFIELD PARK 29 HAST GARFIELD PARK 21 HAST GARFIELD PARK 27 HAST GARFIELD PARK 28 HAST GARFIELD PARK 29 HAST GARFIELD PARK 21 HAST GARFIELD PARK 22 HAST GARFIELD PARK 23 HAST GARFIELD PARK 24 HAST GARFIELD PARK 25 HAST GARFIELD PARK 26 HAST GARFIELD PARK 27 HAST GARFIELD PARK 27 HAST GARFIELD PARK 28 HAST GARFIELD PARK 29 HAST GARFIELD PARK 21 HA | Unverified Unverified Verified Verified Verified Unverified Partially Verified Unverified Unverified Unverified Unverified Unverified Verified | 8/11/2003 |
| 17-18-107-027-0000 16-11-121-000000000000000000000000000000 | 2241 W MONROE ST 2244 W ADAMS ST 641 N ST LOUIS AVE 515 N LAWNDALE AVE 430 N LAWNDALE AVE 443 N LAWNDALE AVE 525 N LAWNDALE AVE 525 N LAWNDALE AVE 525 N LAWNDALE AVE 535 N AVERS AVE 740 N HAMLIN AVE 740 N HAMLIN AVE 545 N ST LOUIS AVE 545 N ST LOUIS AVE 546 N ST LOUIS AVE 546 N ST LOUIS AVE 547 N ST LOUIS AVE 548 N ST LOUIS AVE 548 N ST LOUIS AVE 549 N ST LOUIS AVE 549 N ST LOUIS AVE 5410 N ST 17 S LAFLIN ST 1456 W MONROE ST 1424 W MONROE ST 1424 W MONROE ST 1424 W MONROE ST 19 S LAFLIN ST 19 S L | Owned by City | RM-5 RM-5 RM-5 RM-5 RF-3 RT-4 RT-4 RT-4 RT-4 RT-4 RT-4 RT-4 RT-4 | 27 NEAR WEST SIDE 27 NEAR WEST SIDE 27 NEAR WEST SIDE 27 HUMBOLDT PARK 27 HEAR WEST SIDE 27 NEAR WEST SIDE 28 THUMBOLDT PARK 27 HUMBOLDT PARK 27 HUMBOLDT PARK 27 HUMBOLDT PARK 27 HUMBOLDT PARK 27 NEAR WEST SIDE 28 TEAT GARFIELD PARK 27 NEAR TEAT GARFIELD PARK 27 NEAR TEAT GARFIELD PARK 28 TEAT GARFIELD PARK 29 TEAT GARFIELD PARK 21 TEAT | Unverified Unverified Verified Verified Verified Unverified Partially Verified Partially Verified Unverified Unverified Unverified Unverified Unverified Unverified Partially Verified Partially Verified Partially Verified Unverified Unverified Unverified Unverified Unverified Unverified Unverified Unverified Verified Verified Verified Verified Verified Verified Verified Verified Verified | 8/11/2003 |
| 17-18-107-027-0000 16-11-121-00000000 16-11-124-020-0000 16-11-131-038-0000 16-11-131-033-0000 16-11-124-016-0000 16-11-124-016-0000 16-11-103-032-0000 16-11-103-032-0000 16-11-103-032-0000 16-11-103-032-0000 16-11-116-005-0000 16-11-116-022-0000 16-11-116-022-0000 16-11-116-022-0000 16-11-116-022-0000 17-17-102-026-0000 17-17-102-045-0000 17-17-102-045-0000 17-17-102-045-0000 17-17-102-045-0000 17-17-102-045-0000 17-17-102-045-0000 16-02-329-046-0000 16-02-329-046-0000 16-02-329-047-0000 16-02-329-047-0000 16-02-329-047-0000 16-13-105-003-0000 16-13-123-025-042-0000 16-13-123-025-042-0000 16-13-123-025-042-0000 16-13-123-025-042-0000 16-13-123-025-042-0000 16-13-123-025-042-0000 16-13-106-003-0000 17-07-327-010-0000 16-13-109-029-0000 16-13-109-029-0000 16-13-109-029-0000 | 2241 W MONROE ST 2244 W ADAMS ST 641 N ST LOUIS AVE 515 N LAWNDALE AVE 430 N LAWNDALE AVE 440 N LAWNDALE AVE 525 N LAWNDALE AVE 525 N LAWNDALE AVE 535 N AVERS AVE 740 N HAMLIN AVE 3825 W CHICAGO AVE 548 N ST LOUIS AVE 545 N ST LOUIS AVE 545 N ST LOUIS AVE 546 N WHIPPLE ST 2824 W FULTON ST 1456 W MONROE ST 1426 W MONROE ST 1426 W MONROE ST 195 LAFLIN ST 2820 W MONROE ST 195 LAFLIN ST 2821 W LAWNDALE AVE 2822 W VAN BUREN ST 2822 W VAN BUREN ST 2824 W WONROE ST 195 LAFLIN ST 845 N TLOUIS AVE 842 N LAWNDALE AVE 2817 W MONROE ST 195 LAFLIN ST 848 N RIOGEWAY AVE 842 N LAWNDALE AVE 2817 W MONROE ST 1817 N ST LOUIS AVE 2825 W VAN BUREN ST 2841 W FIFTH AVE 2019 W WASHINGTON BLVD 2955 W JACKSON BLVD 2830 W WILCOX ST 2740 W MADISON ST | Owned by City | RM-5 RM-5 RM-5 RM-5 RS-3 RT-4 RT-4 RT-4 RT-4 RT-4 RT-4 RT-4 RT-4 | 27 NEAR WEST SIDE 27 NEAR WEST SIDE 27 NEAR WEST SIDE 27 NEAR WEST SIDE 27 HUMBOLDT PARK 28 HUMBOLDT PARK 29 HUMBOLDT PARK 20 NEAR WEST SIDE 20 NEAR WEST SIDE 21 NEAR WEST SIDE 27 HUMBOLDT PARK 27 HUMBOLDT PARK 28 HUMBOLDT PARK 29 HUMBOLDT PARK 21 HUMBOLDT PARK 21 HUMBOLDT PARK 22 HUMBOLDT PARK 23 HUMBOLDT PARK 24 HUMBOLDT PARK 25 HUMBOLDT PARK 26 HUMBOLDT PARK 27 HUMBOLDT PARK 28 HUMBOLDT PARK 29 HUMBOLDT PARK 21 HUMBOLDT PARK 21 HUMBOLDT PARK 22 HAST GARFIELD PARK 23 HAST GARFIELD PARK 24 HUMBOLDT PARK 25 HAST GARFIELD PARK 26 HAST GARFIELD PARK 27 HAST GARFIELD PARK 28 HAST GARFIELD PARK 29 HAST GARFIELD PARK 21 HAST GARFIELD PARK 21 HAST GARFIELD PARK 21 HAST GARFIELD PARK 21 HAST GARFIELD PARK 22 HAST GARFIELD PARK 23 HAST GARFIELD PARK 24 HAST GARFIELD PARK 25 HAST GARFIELD PARK 26 HAST GARFIELD PARK 27 HAST GARFIELD PARK 27 HAST GARFIELD PARK 28 HAST GARFIELD PARK 29 HAST GARFIELD PARK 21 HAST GARFIELD PARK 22 HAST GARFIELD PARK 23 HAST GARFIELD PARK 24 HAST GARFIELD PARK 25 HAST GARFIELD PARK 26 HAST GARFIELD PARK 27 HAST GARFIELD PARK 26 HAST GARFIELD PARK 27 HAST GARFIELD PARK 27 HA | Unverified Unverified Verified Verified Verified Verified Unverified Verified Partially Verified Partially Verified Partially Verified Verified Unverified Unverified Unverified Verified | 8/11/2003 |
| 17-18-107-027-0000 16-11-121-000000000000000000000000000000 | 2241 W MONROE ST 2244 W ADAMS ST 641 N ST LOUIS AVE 515 N LAWNDALE AVE 430 N LAWNDALE AVE 443 N LAWNDALE AVE 525 N LAWNDALE AVE 525 N LAWNDALE AVE 525 N LAWNDALE AVE 535 N AVERS AVE 740 N HAMLIN AVE 740 N HAMLIN AVE 545 N ST LOUIS AVE 545 N ST LOUIS AVE 546 N ST LOUIS AVE 546 N ST LOUIS AVE 547 N ST LOUIS AVE 548 N ST LOUIS AVE 548 N ST LOUIS AVE 549 N ST LOUIS AVE 549 N ST LOUIS AVE 5410 N ST 17 S LAFLIN ST 1456 W MONROE ST 1424 W MONROE ST 1424 W MONROE ST 1424 W MONROE ST 19 S LAFLIN ST 19 S L | Owned by City | RM-5 RM-5 RM-5 RM-5 RF-3 RT-4 RT-4 RT-4 RT-4 RT-4 RT-4 RT-4 RT-4 | 27 NEAR WEST SIDE 27 NEAR WEST SIDE 27 NEAR WEST SIDE 27 HUMBOLDT PARK 27 HEAR WEST SIDE 27 NEAR WEST SIDE 28 THUMBOLDT PARK 27 HUMBOLDT PARK 27 HUMBOLDT PARK 27 HUMBOLDT PARK 27 HUMBOLDT PARK 27 NEAR WEST SIDE 28 TEAT GARFIELD PARK 27 NEAR TEAT GARFIELD PARK 27 NEAR TEAT GARFIELD PARK 28 TEAT GARFIELD PARK 29 TEAT GARFIELD PARK 21 TEAT | Unverified Unverified Verified Verified Verified Unverified Partially Verified Partially Verified Unverified Unverified Unverified Unverified Unverified Unverified Partially Verified Partially Verified Partially Verified Unverified Unverified Unverified Unverified Unverified Unverified Unverified Unverified Verified Verified Verified Verified Verified Verified Verified Verified Verified | 8/11/2003 |

| 16-13-103-013-0000 | 2911 W MADISON ST | Owned by City - | C1-2 | 27 EAST GARFIELD PARK | Unverified - | - |
|---------------------------------------------------------------------------------------------------------------------------------------------------------------------------------------------------------------------------------------------------------------------------------------------------------------------------------------------------------------------------------------------------------------------------------------------------------------------------------------------------------------------------------------------------------------------------------------------------------------------------------------------------------------------------------------------------------------------------------------------------------------------------------------------------------------------------------------|----------------------------------------------------------------------------------------------------------------------------------------------------------------------------------------------------------------------------------------------------------------------------------------------------------------------------------------------------------------------------------------------------------------------------------------------------------------------------------|---------------------------------------------------------------------------------------------------------------------------------------------------------------------------------------------------------------------------------------------------------------------------------------------------------------------------------------------------------------------------------------------------------------------------------------------------------------------------------------------------------------------------------------------------------------------------------------------------------------------------------------------------------------------------------------------------------------|--------------------------------------------------------------------------------------------------------------------------------------------------------------------------------------------------------------------------------------------------------------------------------------------------------------------------------------------------------------------------------------------------------------------------------------------------------------------------------------------------------------------------------------------------------------------------------------------------------------------------------------------------------------------------------------------------------------------------------------------------------------------------------------------------------------------------------------------------------------------------------------------------------------------------------------------------------------------------------------------------------------------------------------------------------------------------------------------------------------------------------------------------------------------------------------------------------------------------------------------------------------------------------------------------------------|---------------------------------------------------------------------------------------------------------------------------------------------------------------------------------------------------------------------------------------------------------------------------------------------------------------------------------------------------------------------------------------------------------------------------------------------------------------------------------------------------------------------------------------------------------------------------------------------------------------------------------------------------------------------------------------------------------------------------------------------------------------------------------------------------------------------------------------------------------------------------------------------------------------------------------|--------------------------------------------------------------------------------------------------------------------------------------------------------------------------------------------------------------------------------------------------------------------------------------------------------------------------------------------------------------------------------------------------------------------------------------------------------------------------------------------------------------------------------------------------------------------------------------------------------------------------------------------------------------------------------------------------------------------------------------------------------------------------------------------------------------------------------------------------------------------------------------------------------------------------------------------------------------------------------------------------------------------------------------------------------------------------------------------------------------------------------------------------------------------------------------------------------------------------------------------------------------------------------------------------------------------------------------------------------------------------------------------------------------------------------------------------------------------------------------------------------------------------------------------------------------------------------------------------------------------------------------------------------------------------------------------------------------------------------------------------------------------------------------------------------------------------------------------------------------------------------------------------------------------------------------------------------------------------------------------------------------------------------------------------------------------------------------------------------------------------------|----------------------------------------------------------------------------------------------------------------------|
| 16-13-202-008-0000 | 2537 W MADISON ST | Owned by City - | C1-2 | 27 NEAR WEST SIDE | Unverified - | - |
| 6-12-322-003-0000 | 2851 W LAKE ST | Owned by City - | M1-2 | 27 EAST GARFIELD PARK | Unverified - | - |
| 6-12-427-055-0000 | 20 N CAMPBELL AVE | Owned by City - | M1-1 | 27 NEAR WEST SIDE | Unverified - | = |
| 5-13-106-011-0000 | 2819 W FIFTH AVE | Owned by City - | C1-2 | 27 EAST GARFIELD PARK | Unverified - | - |
| 5-13-205-040-0000 | 2611 W MONROE ST | Owned by City - | M1-2 | 27 EAST GARFIELD PARK | Unverified - | - |
| 5-12-428-024-0000 | 2426 W MADISON ST | Owned by City - | B3-3 | 27 NEAR WEST SIDE | Unverified - | - |
| 5-13-209-048-0000 | 2617 W WILCOX ST | Owned by City - | PD 843 | 27 EAST GARFIELD PARK | Unverified - | - |
| 5-12-312-017-0000 | 3128 W LAKE ST 953 N DRAKE AVE | Owned by City - | M1-3 | 27 EAST GARFIELD PARK 27 HUMBOLDT PARK | Unverified - | 0/12/2016 |
| 6-02-416-002-0000 6-12-416-018-0000 | 2519 W LAKE ST | Owned by City - Owned by City - | RS-3 PMD 4 | 27 NEAR WEST SIDE | Verified Unverified - | 9/13/2016 - |
| 6-12-329-040-0000 | 3014 W MADISON ST | Owned by City - | B3-2 | 27 EAST GARFIELD PARK | Unverified - | - |
| 6-12-331-034-0000 | 2832 W MADISON ST | Owned by City - | C1-2 | 27 EAST GARFIELD PARK | Unverified - | _ |
| 6-02-427-024-0000 | 838 N CHRISTIANA AVE | Owned by City - | RS-3 | 27 HUMBOLDT PARK | Verified | 9/26/1978 - |
| 7-05-412-035-0000 | 934 N ELSTON AVE | Owned by City - | M3-3 | 27 WEST TOWN | Partially Verified - | - |
| 6-12-427-063-0000 | 2547 W WARREN BLVD | Owned by City - | RT-4 | 27 NEAR WEST SIDE | Unverified - | - |
| 6-12-308-058-0000 | 3101 W FULTON BLVD | Owned by City - | POS-2 | 27 EAST GARFIELD PARK | Partially Verified | 8/10/1970 - |
| 6-02-420-032-0000 | 824 N ST LOUIS AVE | Owned by City - | RS-3 | 27 HUMBOLDT PARK | Unverified - | - |
| 7-04-420-011-0000 | 318 W OAK ST | Owned by City - | B3-3 | 27 NEAR NORTH SIDE | Partially Verified - | - |
| 6-13-121-004-0000 | 2949 W JACKSON BLVD | Owned by City - | RT-4 | 27 EAST GARFIELD PARK | Unverified - | - |
| 6-02-419-016-0000 | 856 N DRAKE AVE | Owned by City - | RS-3 | 27 HUMBOLDT PARK | Unverified - | - |
| 5-12-415-031-0000 | 2659 W LAKE ST | Owned by City - | M1-2 | 27 EAST GARFIELD PARK | Partially Verified | 4/27/1973 - |
| 5-13-223-020-0000 | 2758 W VAN BUREN ST | Owned by City - | C1-3 | 27 EAST GARFIELD PARK | Partially Verified | 2/24/1976 - |
| 7-04-420-023-0000 | 314 W OAK ST | Owned by City - | PD 477 | 27 NEAR NORTH SIDE | Partially Verified - | - |
| 5-02-402-020-0000 | 3524 W THOMAS ST | Owned by City - | POS-2 | 27 HUMBOLDT PARK | Unverified - | - |
| 7-05-412-004-0000 | 959 N RACINE AVE | Owned by City - | RT-4 | 27 WEST TOWN | Partially Verified - | - |
| 6-02-313-044-0000 6-12-427-042-0000 | 1002 N RIDGEWAY AVE 2512 W MADISON ST | Owned by City - Owned by City - | B1-2 C2-2 | 27 HUMBOLDT PARK 27 NEAR WEST SIDE | Unverified - Partially Verified | 8/4/1971 - |
| 5-12-312-012-0000 5-12-312-012-0000 | 3152 W LAKE ST | Owned by City - | C1-3 | 27 EAST GARFIELD PARK | Partially Verified | 5/10/1972 - |
| 6-13-208-004-0000 | 2751 W WILCOX ST | Owned by City - | RT-4 | 27 EAST GARFIELD PARK | Partially Verified | 6/12/1980 - |
| 6-13-204-045-0000 | 2752 W WILCOX ST | Owned by City - | RT-4 | 27 EAST GARFIELD PARK | Partially Verified | 6/13/1972 - |
| 5-12-427-043-0000 | 2510 W MADISON ST | Owned by City - | C2-2 | 27 NEAR WEST SIDE | Partially Verified | 6/23/1969 - |
| i-13-104-007-0000 | 2953 W MONROE ST | Owned by City - | RT-4 | 27 EAST GARFIELD PARK | Unverified - | -, -/==== |
| 5-12-427-026-0000 | 2507 W WARREN BLVD | Owned by City - | M1-1 | 27 NEAR WEST SIDE | Partially Verified | 12/11/1986 - |
| 5-12-322-001-0000 | 2857 W LAKE ST | Owned by City - | M1-2 | 27 EAST GARFIELD PARK | Unverified - | |
| 6-13-108-014-0000 | 2933 W FIFTH AVE | Owned by City - | C1-2 | 27 EAST GARFIELD PARK | Partially Verified | 9/25/1974 - |
| 7-07-327-023-0000 | 2046 W WARREN BLVD | Owned by City - | C1-3 | 27 NEAR WEST SIDE | Unverified - | |
| 5-13-108-021-0000 | 2911 W MONROE ST | Owned by City - | RT-4 | 27 EAST GARFIELD PARK | Partially Verified | 3/28/1973 - |
| 5-12-306-020-0000 | 324 N FRANCISCO AVE | Owned by City - | PMD 4 | 27 EAST GARFIELD PARK | Partially Verified | 7/29/1971 - |
| 5-13-223-021-0000 | 2754 W VAN BUREN ST | Owned by City - | C1-3 | 27 EAST GARFIELD PARK | Unverified - | - |
| 5-12-419-017-0000 | 2541 W MAYPOLE AVE | Owned by City - | M1-2 | 27 NEAR WEST SIDE | Partially Verified | 3/20/1973 - |
| 5-12-427-044-0000 | 2508 W MADISON ST | Owned by City - | C2-2 | 27 NEAR WEST SIDE | Partially Verified | 9/19/1972 - |
| 5-02-330-030-0000 | 830 N LAWNDALE AVE | Owned by City - | RS-3 | 27 HUMBOLDT PARK | Unverified - | = |
| 7-07-326-005-0000 | 2135 W WASHINGTON BLVD | Owned by City - | RT-4 | 27 NEAR WEST SIDE | Partially Verified - | - |
| 5-02-316-001-0000 | 1059 N MONTICELLO AVE | Owned by City - | RS-3 | 27 HUMBOLDT PARK | Unverified - | - |
| 5-13-223-023-0000 | 2750 W VAN BUREN ST | Owned by City - | C1-3 | 27 EAST GARFIELD PARK | Unverified - | - |
| 5-13-223-022-0000 | 2752 W VAN BUREN ST | Owned by City - | C1-3 | 27 EAST GARFIELD PARK | Unverified - | - |
| 7-04-420-009-0000 | 325 W WENDELL ST | Owned by City - | B3-2 | 27 NEAR NORTH SIDE | Partially Verified - | - |
| 5-12-316-011-0000 | 209 N MOZART ST | Owned by City - | M1-2 | 27 EAST GARFIELD PARK | Unverified - | 2/4/4075 |
| 6-13-108-005-0000 6-12-314-042-0000 | 2957 W FIFTH AVE 216 N FRANCISCO AVE | Owned by City - Owned by City - | C1-2 M1-2 | 27 EAST GARFIELD PARK 27 EAST GARFIELD PARK | Partially Verified Partially Verified | 2/4/1975 - |
| 7-18-110-019-0000 | 120 S HOYNE AVE | Owned by City - | POS-2 | 27 NEAR WEST SIDE | Unverified - | 9/2/1986 - |
| 5-12-427-025-0000 | 2509 W WARREN BLVD | Owned by City - | M1-1 | 27 NEAR WEST SIDE | Partially Verified | 11/5/1973 - |
| 5-11-207-025-0000 | 3250 W CHICAGO AVE | Owned by City - | PD 407 | 27 HUMBOLDT PARK | Partially Verified | 6/30/1931 - |
| 5-13-103-020-0000 | 2952 W MONROE ST | Owned by City - | RT-4 | 27 EAST GARFIELD PARK | Unverified - | 0/30/1331 |
| 5-02-306-013-0000 | 1125 N LAWNDALE AVE | Owned by City - | RS-3 | 27 HUMBOLDT PARK | Unverified - | _ |
| 5-12-311-038-0000 | 253 N FRANCISCO AVE | Owned by City - | RT-4 | 27 EAST GARFIELD PARK | Partially Verified | 1/30/1980 - |
| 5-13-223-029-0000 | 2734 W VAN BUREN ST | Owned by City - | M1-3 | 27 EAST GARFIELD PARK | Partially Verified | 10/18/1979 - |
| 7-07-435-003-0000 | 1641 W WARREN BLVD | Owned by City - | RT-4 | 27 NEAR WEST SIDE | Unverified - | |
| 5-12-314-026-0000 | 217 N SACRAMENTO BLVD | Owned by City - | M1-2 | 27 EAST GARFIELD PARK | Unverified - | - |
| 5-12-427-018-0000 | 2525 W WARREN BLVD | Owned by City - | RT-4 | 27 NEAR WEST SIDE | Partially Verified | 11/14/1989 - |
| 7-18-114-017-0000 | 212 S BELL AVE | Owned by City - | RM-5 | 27 NEAR WEST SIDE | Partially Verified - | - |
| '-07-434-020-0000 | 1710 W MADISON ST | Owned by City - | C1-3 | 27 NEAR WEST SIDE | Partially Verified - | - |
| 5-13-123-017-0000 | 329 S FRANCISCO AVE | Owned by City - | RT-4 | 27 EAST GARFIELD PARK | Partially Verified | 8/6/1980 - |
| 7-07-409-041-0000 | 1810 W WALNUT ST | Owned by City - | PMD 4 | 27 NEAR WEST SIDE | Partially Verified - | - |
| 7-07-409-031-0000 | 1836 W WALNUT ST | Owned by City - | PMD 4 | 27 NEAR WEST SIDE | Partially Verified - | = |
| -13-108-009-0000 | 2947 W FIFTH AVE | Owned by City - | C1-2 | 27 EAST GARFIELD PARK | Unverified - | Ē |
| 7-04-310-025-0000 | 1106 N LARRABEE ST | Owned by City - | C1-2 | 27 NEAR NORTH SIDE | Unverified - | = |
| 7-07-327-022-0000 | 2048 W WARREN BLVD | Owned by City - | C1-3 | 27 NEAR WEST SIDE | Unverified - | - |
| 5-13-216-027-0000 | 317 S CALIFORNIA AVE | Owned by City - | B3-2 | 27 EAST GARFIELD PARK | Partially Verified | 9/26/1973 - |
| 7-18-102-053-0000 | 2128 W MONROE ST | Owned by City - | RM-5 | 27 NEAR WEST SIDE | Partially Verified - | - |
| 5-13-105-005-0000 | 2843 W MADISON ST | Owned by City - | C1-2 | 27 EAST GARFIELD PARK | Partially Verified | 10/12/1982 - |
| 05 443 005 0000 | | Owned by City - | RT-4 | 27 WEST TOWN | Partially Verified - | = |
| | 957 N RACINE AVE | | | 27 NEAD MODELL CIDE | | - |
| -04-420-010-0000 | 325 W WENDELL ST | Owned by City - | B3-2 RT-4 | 27 NEAR NORTH SIDE | Partially Verified - | |
| -04-420-010-0000 -13-108-043-0000 | 325 W WENDELL ST 2912 W WILCOX ST | Owned by City - Owned by City - | RT-4 | 27 EAST GARFIELD PARK | Unverified - | - 5/19/1077 |
| -04-420-010-0000 i-13-108-043-0000 i-13-116-030-0000 | 325 W WENDELL ST 2912 W WILCOX ST 2938 W JACKSON BLVD | Owned by City - Owned by City - Owned by City - | RT-4 RT-4 | 27 EAST GARFIELD PARK 27 EAST GARFIELD PARK | Unverified - Partially Verified | 5/18/1977 - - |
| -04-420-010-0000 -13-108-043-0000 -13-116-030-0000 -02-330-029-0000 | 325 W WENDELL ST 2912 W WILCOX ST 2938 W JACKSON BLVD 832 N LAWNDALE AVE | Owned by City - Owned by City - Owned by City - Owned by City - | RT-4 RT-4 RS-3 | 27 EAST GARFIELD PARK 27 EAST GARFIELD PARK 27 HUMBOLDT PARK | Unverified - Partially Verified Unverified - | 5/18/1977 - - |
| 7-04-420-010-0000 5-13-108-043-0000 5-13-116-030-0000 5-02-330-029-0000 7-17-102-040-0000 | 325 W WENDELL ST 2912 W WILCOX ST 2938 W JACKSON BLVD 832 N LAWNDALE AVE 1414 W MONROE ST | Owned by City - | RT-4 RT-4 RS-3 RM-5 | 27 EAST GARFIELD PARK 27 EAST GARFIELD PARK 27 HUMBOLDT PARK 27 NEAR WEST SIDE | Unverified - Partially Verified Unverified - Partially Verified - | - |
| 7-04-420-010-0000 5-13-108-043-0000 5-13-116-030-0000 5-02-330-029-0000 7-17-102-040-0000 5-13-109-046-0000 | 325 W WENDELL ST 2912 W WILCOX ST 2938 W JACKSON BLVD 832 N LAWNDALE AVE 1414 W MONROE ST 2813 W MONROE ST | Owned by City - | RT-4 RT-4 RS-3 RM-5 RT-4 | 27 EAST GARFIELD PARK 27 EAST GARFIELD PARK 27 HUMBOLDT PARK 27 NEAR WEST SIDE 27 EAST GARFIELD PARK | Unverified - Partially Verified Unverified - Partially Verified - Partially Verified | - - 3/11/1965 - |
| 7-04-420-010-0000 5-13-108-043-0000 5-13-116-030-0000 5-02-330-029-0000 7-17-102-040-0000 5-13-109-046-0000 7-09-107-004-0000 | 325 W WENDELL ST 2912 W WILCOX ST 2938 W JACKSON BLVD 832 N LAWNDALE AVE 1414 W MONROE ST 2813 W MONROE ST 468 N JEFFERSON ST | Owned by City - | RT-4 RT-4 RS-3 RM-5 RT-4 DS-5 | 27 EAST GARFIELD PARK 27 EAST GARFIELD PARK 27 HUMBOLDT PARK 27 NEAR WEST SIDE 27 EAST GARFIELD PARK 27 WEST TOWN | Unverified - Partially Verified - Unverified - Partially Verified - Partially Verified Partially Verified | 3/11/1965 - 7/9/2018 - |
| -04-420-010-0000 -13-108-043-0000 -13-116-030-0000 -02-330-029-0000 -17-102-040-0000 -13-109-046-0000 -12-419-009-0000 | 325 W WENDELL ST 2912 W WILCOX ST 2938 W JACKSON BLVD 832 N LAWNDALE AVE 1414 W MONROE ST 2813 W MONROE ST 468 N JEFFERSON ST 2559 W MAYPOLE AVE | Owned by City | RT-4 RT-4 RS-3 RM-5 RT-4 DS-5 M1-1 | 27 EAST GARFIELD PARK 27 EAST GARFIELD PARK 27 HUMBOLDT PARK 27 NEAR WEST SIDE 27 EAST GARFIELD PARK 27 WEST TOWN 27 NEAR WEST SIDE | Unverified - Partially Verified - Unverified - Partially Verified - Partially Verified Partially Verified Partially Verified | - - 3/11/1965 - |
| -04-420-010-0000 -13-108-043-0000 -13-116-030-0000 -02-330-029-0000 -17-102-040-0000 -13-109-046-0000 -09-107-004-0000 -12-419-009-0000 -12-419-056-0000 | 325 W WENDELL ST 2912 W WILCOX ST 2938 W JACKSON BLVD 832 N LAWNDALE AVE 1414 W MONROE ST 2813 W MONROE ST 468 N JEFFERSON ST 2559 W MAYPOLE AVE 18 N CAMPBELL AVE | Owned by City - | RT-4 RT-4 RS-3 RM-5 RT-4 DS-5 M1-1 M1-1 | 27 EAST GARFIELD PARK 27 EAST GARFIELD PARK 27 HUMBOLDT PARK 27 NEAR WEST SIDE 27 EAST GARFIELD PARK 27 WEST TOWN | Unverified - Partially Verified - Unverified - Partially Verified - Partially Verified Partially Verified Partially Verified Unverified - | 3/11/1965 - 7/9/2018 - |
| -04-420-010-0000 -13-108-043-0000 -13-116-030-0000 -02-330-029-0000 -17-102-040-0000 -13-109-046-0000 -09-107-004-0000 -12-419-009-0000 -12-425-0000 -02-423-021-0000 | 325 W WENDELL ST 2912 W WILCOX ST 2938 W JACKSON BLVD 832 N LAWNDALE AVE 1414 W MONROE ST 2813 W MONROE ST 468 N JEFFERSON ST 2559 W MAYPOLE AVE | Owned by City | RT-4 RT-4 RS-3 RM-5 RT-4 DS-5 M1-1 | 27 EAST GARFIELD PARK 27 EAST GARFIELD PARK 27 HUMBOLDT PARK 27 NEAR WEST SIDE 27 EAST GARFIELD PARK 27 WEST TOWN 27 NEAR WEST SIDE 27 NEAR WEST SIDE 27 NEAR WEST SIDE | Unverified - Partially Verified - Partially Verified - Partially Verified - Partially Verified Partially Verified Partially Verified Partially Verified Unverified - Partially Verified - | 3/11/1965 - 7/9/2018 - |
| -04-420-010-0000 -13-108-043-0000 -13-108-043-0000 -12-13-116-030-0000 -02-330-029-0000 -17-102-040-0000 -13-109-046-0000 -09-107-004-0000 -12-419-009-0000 -12-419-009-0000 -12-423-021-0000 -12-312-010-0000 | 325 W WENDELL ST 2912 W WILCOX ST 2938 W JACKSON BLVD 832 N LAWNDALE AVE 1414 W MONROE ST 2813 W MONROE ST 468 N JEFFERSON ST 2559 W MAYPOLE AVE 18 N CAMPBELL AVE 943 N HOMAN AVE | Owned by City - | RT-4 RT-4 RS-3 RM-5 RT-4 DS-5 M1-1 M1-1 RS-3 | 27 EAST GARFIELD PARK 27 EAST GARFIELD PARK 27 HUMBOLDT PARK 27 NEAR WEST SIDE 27 EAST GARFIELD PARK 27 WEST TOWN 27 NEAR WEST SIDE 27 HUMBOLDT PARK | Unverified - Partially Verified - Unverified - Partially Verified - Partially Verified Partially Verified Partially Verified Unverified - | 3/11/1965 - 7/9/2018 - 5/16/1966 - |
| -04-420-010-000 -13-108-043-000 -13-116-030-0000 -02-330-029-0000 -13-109-046-0000 -09-107-004-0000 -12-419-009-0000 -12-427-056-0000 -02-423-021-0000 -12-312-010-0000 -12-427-045-0000 | 325 W WENDELL ST 2912 W WILCOX ST 2938 W JACKSON BLVD 832 N LAWNDALE AVE 1414 W MONROE ST 2813 W MONROE ST 468 N JEFFERSON ST 2559 W MAYPOLE AVE 18 N CAMPBELL AVE 943 N HOMAN AVE 3148 W LAKE ST | Owned by City | RT-4 RT-4 RS-3 RM-5 RT-4 DS-5 M1-1 M1-1 RS-3 M1-3 | 27 EAST GARFIELD PARK 27 EAST GARFIELD PARK 27 HUMBOLDT PARK 27 NEAR WEST SIDE 27 EAST GARFIELD PARK 27 WEST TOWN 27 NEAR WEST SIDE 27 NEAR WEST SIDE 27 HEAR WEST SIDE 27 HEAR GARFIELD PARK 27 EAST GARFIELD PARK | Unverified - Partially Verified - Unverified - Partially Verified - Partially Verified Partially Verified Partially Verified Unverified - Partially Verified - Partially Verified - Partially Verified - | 3/11/1965 - 7/9/2018 - 5/16/1966 - - 2/27/1980 - |
| -04-420-010-0000 -13-116-030-0000 -13-116-030-0000 -02-330-029-0000 -17-102-040-0000 -13-13-109-046-0000 -09-107-004-0000 -12-419-009-0000 -12-419-009-0000 -12-423-021-0000 -12-312-010-0000 -12-312-010-0000 -12-312-010-0000 -13-312-010-0000 -13-310-013-0000 | 325 W WENDELL ST 2912 W WILCOX ST 2938 W JACKSON BLVD 832 N LAWNDALE AVE 1414 W MONROE ST 468 N JEFFERSON ST 2559 W MAYPOLE AVE 18 N CAMPBELL AVE 943 N HOMAN AVE 3148 W LAKE ST 2514 W MADISON ST | Owned by City - | RT-4 RT-4 RS-3 RM-5 RT-4 DS-5 M1-1 M1-1 RS-3 M1-3 C2-2 | 27 EAST GARFIELD PARK 27 EAST GARFIELD PARK 27 HUMBOLDT PARK 27 NEAR WEST SIDE 27 EAST GARFIELD PARK 27 WEST TOWN 27 NEAR WEST SIDE 27 NEAR WEST SIDE 27 HUMBOLDT PARK 27 EAST GARFIELD PARK 27 EAST GARFIELD PARK 27 NEAR WEST SIDE | Unverified - Partially Verified - Unverified - Partially Verified - Partially Verified Partially Verified Partially Verified Unverified - Partially Verified - Partially Verified - Partially Verified Partially Verified | 3/11/1965 - 7/9/2018 - 5/16/1966 - - 2/27/1980 - 2/8/1982 - |
| -04-420-010-0000 -13-108-043-0000 -13-108-043-0000 -13-116-300-0000 -02-330-029-0000 -17-102-040-0000 -13-109-046-0000 -09-107-004-0000 -12-419-009-0000 -12-419-009-0000 -12-423-021-0000 -12-427-041-0000 -12-427-041-0000 | 325 W WENDELL ST 2912 W WILCOX ST 2938 W JACKSON BLVD 832 N LAWNDALE AVE 1414 W MONROE ST 2813 W MONROE ST 468 N JEFFERSON ST 2559 W MAYPOLE AVE 18 N CAMPBELL AVE 943 N HOMAN AVE 3148 W LAKE ST 2514 W MADISON ST 2827 W MONROE ST | Owned by City | RT-4 RT-4 RS-3 RM-5 RT-4 DS-5 M1-1 M1-1 RS-3 M1-3 C2-2 RT-4 | 27 EAST GARFIELD PARK 27 EAST GARFIELD PARK 27 HUMBOLDT PARK 27 NEAR WEST SIDE 27 EAST GARFIELD PARK 27 WEST TOWN 27 NEAR WEST SIDE 27 HUMBOLDT PARK 27 EAST GARFIELD PARK 27 EAST GARFIELD PARK 27 EAST GARFIELD PARK 27 NEAR WEST SIDE 27 EAST GARFIELD PARK 27 EAST GARFIELD PARK | Unverified - Partially Verified - Partially Verified - Partially Verified - Partially Verified Partially Verified Partially Verified Unverified - Partially Verified - Partially Verified Partially Verified Partially Verified Partially Verified | 3/11/1965 - 7/9/2018 - 5/16/1966 - - 2/27/1980 - 2/8/1982 - |
| -04-420-010-000 -13-116-030-000 -13-116-030-0000 -02-330-029-0000 -13-109-046-0000 -13-109-046-0000 -12-419-009-0000 -12-427-056-0000 -02-423-021-0000 -12-320-010-0000 -12-427-041-0000 -13-109-013-0000 -13-309-013-0000 -13-309-013-0000 -12-330-0000 -12-330-0000 -12-330-0000 | 325 W WENDELL ST 2912 W WILCOX ST 2938 W JACKSON BLVD 832 N LAWNDALE AVE 1414 W MONROE ST 2813 W MONROE ST 468 N JEFFERSON ST 2559 W MAYPOLE AVE 18 N CAMPBELL AVE 943 N HOMAN AVE 3148 W LAKE ST 2514 W MADISON ST 2827 W MONROE ST 1816 W WALNUT ST | Owned by City | RT-4 RT-4 RS-3 RM-5 RT-4 DS-5 M1-1 M1-1 RS-3 M1-3 C2-2 RT-4 PMD 4 | 27 EAST GARFIELD PARK 27 EAST GARFIELD PARK 27 HUMBOLDT PARK 27 NEAR WEST SIDE 27 EAST GARFIELD PARK 27 WEST TOWN 27 NEAR WEST SIDE 27 NEAR WEST SIDE 27 NEAR WEST SIDE 27 HEAR WEST SIDE 27 HEAR WEST SIDE 27 HUMBOLDT PARK 27 EAST GARFIELD PARK 27 NEAR WEST SIDE 27 EAST GARFIELD PARK 27 NEAR WEST SIDE 27 EAST GARFIELD PARK 27 NEAR WEST SIDE | Unverified - Partially Verified - Partially Verified - Partially Verified - Partially Verified Partially Verified Partially Verified Unverified - Partially Verified - Partially Verified Partially Verified Partially Verified Partially Verified Partially Verified Partially Verified | 3/11/1965 - 7/9/2018 - 5/16/1966 - - 2/27/1980 - 2/8/1982 - 12/27/1979 - |
| -04-420-010-0000 -13-116-030-0000 -13-116-030-0000 -02-330-029-0000 -17-102-040-0000 -13-109-046-0000 -09-107-004-0000 -12-419-009-0000 -12-419-009-0000 -12-412-010-0000 -12-312-010-0000 -12-312-010-0000 -12-312-010-0000 -13-3109-013-0000 -13-1109-013-0000 -13-1109-013-0000 -13-112-330-045-0000 -08-218-025-0000 | 325 W WENDELL ST 2912 W WILCOX ST 2938 W JACKSON BLVD 832 N LAWNDALE AVE 1414 W MONROE ST 2813 W MONROE ST 468 N JEFFERSON ST 2559 W MAYPOLE AVE 18 N CAMPBELL AVE 943 N HOMAN AVE 3148 W LAKE ST 2514 W MADISON ST 2827 W MONROE ST 1816 W WALNUT ST 2914 W MADISON ST | Owned by City | RT-4 RT-4 RS-3 RM-5 RT-4 DS-5 M1-1 M1-1 RS-3 M1-3 C2-2 RT-4 PMD 4 C1-2 | 27 EAST GARFIELD PARK 27 EAST GARRIELD PARK 27 HUMBOLDT PARK 27 NEAR WEST SIDE 27 EAST GARFIELD PARK 27 WEST TOWN 27 NEAR WEST SIDE 27 NEAR WEST SIDE 27 NEAR WEST SIDE 27 HUMBOLDT PARK 27 EAST GARFIELD PARK 27 NEAR WEST SIDE 27 EAST GARFIELD PARK | Unverified - Partially Verified - Partially Verified - Partially Verified - Partially Verified Partially Verified Partially Verified - Partially Verified - Partially Verified | 3/11/1965 - 7/9/2018 - 5/16/1966 - - 2/27/1980 - 2/8/1982 - 12/27/1979 - |
| -04-420-010-0000 -13-13-08-043-0000 -13-13-16-030-0000 -02-330-029-0000 -17-102-040-0000 -13-109-046-0000 -09-107-004-0000 -12-419-009-0000 -12-419-009-0000 -12-419-009-0000 -12-312-011-0000 -12-312-011-0000 -12-312-011-0000 -13-3109-013-0000 -07-409-039-0000 -12-33-0045-0000 -08-218-025-0000 -12-312-0000 | 325 W WENDELL ST 2912 W WILCOX ST 2938 W JACKSON BLVD 832 N LAWNDALE AVE 1414 W MONROE ST 2813 W MONROE ST 468 N JEFFERSON ST 2559 W MAYPOLE AVE 118 N CAMPBELL AVE 943 N HOMAN AVE 3148 W LAKE ST 2514 W MADDISON ST 2827 W MONROE ST 1816 W WALNUT ST 2914 W WALDISON ST 1014 W ERIE ST | Owned by City | RT-4 RT-4 RS-3 RM-5 RT-4 DS-5 M1-1 M1-1 RS-3 M1-3 C2-2 RT-4 PMD 4 C1-2 B2-5 | 27 EAST GARFIELD PARK 27 EAST GARFIELD PARK 27 HUMBOLDT PARK 27 NEAR WEST SIDE 27 EAST GARFIELD PARK 27 WEST TOWN 27 NEAR WEST SIDE 27 NEAR WEST SIDE 27 HUMBOLDT PARK 27 EAST GARFIELD PARK 27 NEAR WEST SIDE 27 EAST GARFIELD PARK 27 WEST TOWN | Unverified - Partially Verified - | 3/11/1965 - 7/9/2018 - 5/16/1966 - 2/27/1980 - 2/8/1982 - 12/27/1979 - 3/24/1982 - |
| **P-04-420-010-0000 -i-13-116-030-0000 -i-13-116-030-0000 -i-02-330-029-0000 ***P-17-102-040-0000 -i-13-109-046-0000 -i-12-419-009-0000 -i-12-419-009-0000 -i-12-427-056-0000 -i-12-312-010-0000 -i-12-312-010-0000 -i-12-312-010-0000 -i-12-312-010-0000 -i-12-312-010-0000 -i-12-312-010-0000 -i-12-312-010-0000 -i-12-312-010-0000 -i-12-312-010-0000 -i-12-311-010-0000 -i-12-310-010-0000 -i-12-310-010-0000 -i-12-310-010-0000 -i-12-311-010-0000 -i-12-310-011-0000 | 325 W WENDELL ST 2912 W WILCOX ST 2938 W JACKSON BLVD 832 N LAWNDALE AVE 1414 W MONROE ST 2813 W MONROE ST 468 N JEFFERSON ST 2559 W MAYPOLE AVE 18 N CAMPBELL AVE 943 N HOMAN AVE 3148 W LAKE ST 2514 W MADISON ST 2827 W MONROE ST 1816 W WALNUT ST 2914 W MADISON ST 1914 W MADISON ST 1914 W MADISON ST 1915 W WALNUT ST 1914 W MADISON ST 1014 W ERIE ST 1014 W ERIE ST | Owned by City | RT-4 RT-4 RS-3 RM-5 RT-4 DS-5 M1-1 M1-1 RS-3 M1-3 C2-2 RT-4 PMD 4 C1-2 B2-5 M1-1 | 27 EAST GARFIELD PARK 27 EAST GARFIELD PARK 27 HUMBOLDT PARK 27 NEAR WEST SIDE 27 EAST GARFIELD PARK 27 WEST TOWN 27 NEAR WEST SIDE 27 NEAR WEST SIDE 27 NEAR WEST SIDE 27 HEAR WEST SIDE 27 HEAR WEST SIDE 27 HEAR WEST SIDE 27 EAST GARFIELD PARK 27 NEAR WEST SIDE 27 EAST GARFIELD PARK 27 NEAR WEST SIDE 27 EAST GARFIELD PARK 27 NEAR WEST SIDE 27 EAST GARFIELD PARK 27 WEST TOWN 27 NEAR WEST SIDE | Unverified - Partially Verified - Partially Verifie | 3/11/1965 - 7/9/2018 - 5/16/1966 2/27/1980 - 2/8/1982 - 12/27/1979 - 3/24/1982 - 8/6/1968 - |
| -04-420-010-0000 -13-116-030-0000 -13-116-030-0000 -02-330-029-0000 -17-102-040-0000 -13-119-040-0000 -12-419-009-0000 -12-419-009-0000 -12-419-009-0000 -12-412-010-0000 -12-312-010-0000 -12-312-010-0000 -13-310-013-0000 -07-409-039-0000 -13-13-130-013-0000 -08-218-025-0000 -13-13-110-013-0000 -07-419-005-0000 -13-13-111-012-10000 -13-111-012-10000 -13-111-012-10000 | 325 W WENDELL ST 2912 W WILCOX ST 2938 W JACKSON BLVD 832 N LAWNDALE AVE 1414 W MONROE ST 2813 W MONROE ST 468 N JEFFERSON ST 2559 W MAYPOLE AVE 18 N CAMPBELL AVE 943 N HOMAN AVE 3148 W LAKE ST 2514 W MADISON ST 2827 W MONROE ST 1816 W WALNUT ST 2914 W MEIE ST 2601 W MAYPOLE AVE 2852 W ADAMS ST | Owned by City | RT-4 RT-4 RS-3 RM-5 RT-4 DS-5 M1-1 M1-1 RS-3 M1-3 C2-2 RT-4 PMD 4 C1-2 B2-5 M1-1 RT-4 | 27 EAST GARFIELD PARK 27 EAST GARRIELD PARK 27 HUMBOLDT PARK 27 NEAR WEST SIDE 27 EAST GARFIELD PARK 27 WEST TOWN 27 NEAR WEST SIDE 27 NEAR WEST SIDE 27 HUMBOLDT PARK 27 NEAR WEST SIDE 27 EAST GARFIELD PARK 27 NEAR WEST SIDE 27 EAST GARFIELD PARK 27 NEAR WEST SIDE 27 EAST GARFIELD PARK 27 WEST GARFIELD PARK 27 WEST TOWN 27 NEAR WEST SIDE 27 EAST GARFIELD PARK 27 WEST SIDE 27 EAST GARFIELD PARK | Unverified - Partially Verified - | 3/11/1965 - 7/9/2018 - 5/16/1966 2/27/1980 - 2/8/1982 - 12/27/1979 - 3/24/1982 - 8/6/1968 - |
| -04-420-010-0000 -1-3-108-043-0000 -1-3-116-030-0000 -1-3-116-030-0000 -1-3-109-046-0000 -1-3-109-046-0000 -1-3-109-046-0000 -1-2-419-009-0000 -1-2-419-009-0000 -1-2-427-056-0000 -1-2-310-10-0000 -1-2-310-10-0000 -1-2-310-0000 -1-2-310-0000 -1-3-310-010-0000 -1-3-310-010-0000 -1-3-310-010-0000 -1-3-310-010-0000 -1-3-310-010-0000 -1-3-311-03-0000 -1-3-311-03-0000 -1-3-311-03-0000 -1-3-311-03-0000 -1-3-311-03-0000 -1-3-311-03-0000 -1-3-310-0000 -1-3-310-0000 -1-3-310-0000 -1-3-310-0000 | 325 W WENDELL ST 2912 W WILCOX ST 2938 W JACKSON BLVD 832 N LAWNDALE AVE 1414 W MONROE ST 2813 W MONROE ST 468 N JEFFERSON ST 2559 W MAYPOLE AVE 18 N CAMPBELL AVE 943 N HOMAN AVE 3148 W LAKE ST 2514 W MADISON ST 2827 W MONROE ST 1816 W WALNUT ST 2914 W MOSON ST 1014 W ERIE ST 2601 W MAYPOLE AVE 2852 W ADAMS ST 1625 W WASHINGTON BLVD 2122 W MADISON ST | Owned by City | RT-4 RT-4 RS-3 RM-5 RT-4 DS-5 RT-4 DS-5 M1-1 M1-1 RS-3 C2-2 RT-4 PMD 4 C1-2 B2-5 M1-1 RT-4 RT-4 RM-5 RT-4 RM-5 RT-4 | 27 EAST GARFIELD PARK 27 EAST GARFIELD PARK 27 HUMBOLDT PARK 27 NEAR WEST SIDE 27 EAST GARFIELD PARK 27 WEST TOWN 27 NEAR WEST SIDE 27 NEAR WEST SIDE 27 NEAR WEST SIDE 27 HUMBOLDT PARK 27 EAST GARFIELD PARK 27 NEAR WEST SIDE 27 EAST GARFIELD PARK 27 NEAR WEST SIDE 27 EAST GARFIELD PARK 27 NEAR WEST SIDE 27 EAST GARFIELD PARK 27 WEST TOWN 27 NEAR WEST SIDE 27 EAST GARFIELD PARK 27 WEST TOWN 27 NEAR WEST SIDE 27 EAST GARFIELD PARK 27 WEST TOWN 27 NEAR WEST SIDE 27 EAST GARFIELD PARK 27 NEAR WEST SIDE | Unverified - Partially Verified - | 3/11/1965 - 7/9/2018 - 5/16/1966 2/27/1980 - 2/8/1982 - 12/27/1979 - 3/24/1982 - 8/6/1968 - |
| -04-420-010-0000 -13-116-030-0000 -13-116-030-0000 -02-330-029-0000 -17-102-040-0000 -13-109-046-0000 -09-107-004-0000 -12-419-009-0000 -12-419-009-0000 -12-419-009-0000 -12-419-009-0000 -12-312-010-0000 -12-312-010-0000 -13-3109-013-0000 -07-409-039-0000 -13-3109-013-0000 -08-218-025-0000 -13-31-310-010-0000 -13-31-3110-010-0000 -07-409-039-0000 -13-31-3110-010-0000 -13-31-3110-010-0000 -13-31-310-010-0000 -13-31-310-010-0000 -13-31-310-0000 | 325 W WENDELL ST 2912 W WILCOX ST 2938 W JACKSON BLVD 832 N LAWNDALE AVE 1414 W MONROE ST 2813 W MONROE ST 468 N JEFFERSON ST 2559 W MAYPOLE AVE 18 N CAMPBELL AVE 943 N HOMAN AVE 3148 W LAKE ST 2514 W MADISON ST 2827 W MONROE ST 1816 W WALNUT ST 2914 W MADISON ST 1014 W ERIE ST 2601 W MAYPOLE AVE 2852 W ADAMS ST 1625 W WASHINGTON BLVD 2122 W MADISON ST 2948 W FIFTH AVE 2948 W FIFTH AVE 2103 W MADISON ST | Owned by City | RT-4 RT-4 RS-3 RM-5 RT-4 DS-5 M1-1 M1-1 RS-3 M1-3 C2-2 RT-4 PMD 4 C1-2 B2-5 M1-1 RT-4 RM-5 RT-4 RM-5 RT-4 RM-5 RT-4 RM-5 | 27 EAST GARFIELD PARK 27 EAST GARFIELD PARK 27 HUMBOLDT PARK 27 HUMBOLDT PARK 27 NEAR WEST SIDE 27 EAST GARFIELD PARK 27 WEST TOWN 27 NEAR WEST SIDE 27 NEAR WEST SIDE 27 HUMBOLDT PARK 27 EAST GARFIELD PARK 27 NEAR WEST SIDE 27 EAST GARFIELD PARK 27 NEAR WEST SIDE 27 EAST GARFIELD PARK 27 NEAR WEST SIDE 27 EAST GARFIELD PARK 27 WEST TOWN 27 NEAR WEST SIDE 27 EAST GARFIELD PARK 27 WEST TOWN 27 NEAR WEST SIDE 27 EAST GARFIELD PARK 27 NEAR WEST SIDE 27 EAST GARFIELD PARK 27 NEAR WEST SIDE 27 EAST GARFIELD PARK 27 NEAR WEST SIDE | Unverified - Partially Verified - Partially - Partially Verified - Partially - Pa | 3/11/1965 - 7/9/2018 - 5/16/1966 - 2/27/1980 - 2/8/1982 - 12/27/1979 - 3/24/1982 - 8/6/1968 - 9/1/1971 - |
| 7-04-420-010-0000 5-13-116-030-0000 5-13-116-030-0000 5-02-330-029-0000 7-17-102-040-0000 5-13-119-030-0000 5-12-319-030-0000 5-12-319-030-0000 5-12-319-030-0000 5-12-312-010-0000 5-12-312-010-0000 5-12-312-010-0000 5-12-312-010-0000 5-13-3109-013-0000 7-07-439-039-0000 5-13-31-310-013-0000 7-07-430-015-0000 7-07-430-015-0000 7-13-110-010-0000 7-13-110-0000 7-13-110-0000 7-13-110-0000 7-13-110-0000 7-13-110-0000 7-13-110-0000 7-13-110-0000 7-13-110-10000 7-13-110-0000 7-13-110-0010 | 325 W WENDELL ST 2912 W WILCOX ST 2938 W JACKSON BLVD 832 N LAWNDALE AVE 1414 W MONROE ST 2813 W MONROE ST 468 N JEFFERSON ST 2559 W MAYPOLE AVE 18 N CAMPBELL AVE 943 N HOMAN AVE 3148 W LAKE ST 2514 W MADISON ST 2827 W MONROE ST 1816 W WALNUT ST 2914 W MOSON ST 1014 W ERIE ST 2601 W MAYPOLE AVE 2852 W ADAMS ST 1625 W WASHINGTON BLVD 2122 W MADISON ST | Owned by City | RT-4 RT-4 RS-3 RM-5 RT-4 DS-5 RT-4 DS-5 M1-1 M1-1 RS-3 C2-2 RT-4 PMD 4 C1-2 B2-5 M1-1 RT-4 RT-4 RM-5 RT-4 RM-5 RT-4 | 27 EAST GARFIELD PARK 27 EAST GARRIELD PARK 27 HAMBOLDT PARK 27 NEAR WEST SIDE 27 EAST GARFIELD PARK 27 WEST TOWN 27 NEAR WEST SIDE 27 NEAR WEST SIDE 27 HAMBOLDT PARK 27 HEAR WEST SIDE 27 HAMBOLDT PARK 27 NEAR WEST SIDE 27 EAST GARFIELD PARK 27 NEAR WEST SIDE 27 EAST GARFIELD PARK 27 WEAR WEST SIDE 27 EAST GARFIELD PARK 27 WEST TOWN 27 NEAR WEST SIDE 27 EAST GARFIELD PARK 27 WEST TOWN 27 NEAR WEST SIDE 27 EAST GARFIELD PARK 27 WEAR WEST SIDE 27 EAST GARFIELD PARK 27 NEAR WEST SIDE 27 EAST GARFIELD PARK | Unverified - Partially Verified - Unverified - Unverified - Unverified - Unverified - Verified | 3/11/1965 - 7/9/2018 - 5/16/1966 2/27/1980 - 2/8/1982 - 12/27/1979 - 3/24/1982 - 8/6/1968 - 9/1/1971 - |
| 7-04-420-010-0000 5-13-116-030-0000 5-13-116-030-0000 5-02-330-029-0000 7-17-102-040-0000 5-13-109-046-0000 5-13-109-046-0000 5-12-419-009-0000 5-12-427-056-0000 5-12-427-056-0000 5-12-427-041-0000 5-12-427-041-0000 5-12-430-041-0000 5-12-430-041-0000 5-12-419-0000 5-12-330-045-0000 7-08-218-025-0000 5-12-419-005-0000 5-13-110-021-0000 7-18-102-007-0000 5-13-110-015-0000 7-18-102-007-0000 5-13-110-015-0000 7-18-102-007-0000 5-13-110-015-0000 7-18-102-015-0000 | 325 W WENDELL ST 2912 W WILCOX ST 2938 W JACKSON BLVD 832 N LAWNDALE AVE 1414 W MONROE ST 2813 W MONROE ST 468 N JEFFERSON ST 2559 W MAYPOLE AVE 18 N CAMPBELL AVE 943 N HOMAN AVE 3148 W LAKE ST 2514 W MADISON ST 2827 W MONROE ST 1816 W WALNUT ST 2914 W MONSOE ST 1014 W ERIE ST 2601 W MAYPOLE AVE 2852 W ADAMS ST 1625 W WASHINGTON BLVD 2122 W MADISON ST 2948 W FIFTH AVE 2103 W MADISON ST 115 S CALIFORNIA AVE 1714 W ADAMS ST | Owned by City | RT-4 RT-4 RT-4 RS-3 RM-5 RT-6 DS-5 M1-1 M1-1 RS-3 M1-3 C2-2 RT-4 PMID 4 C1-2 B2-5 M1-1 RT-4 RT-4 RT-4 RT-4 RT-4 RT-4 RT-4 RT-4 | 27 EAST GARFIELD PARK 27 EAST GARFIELD PARK 27 HUMBOLDT PARK 27 NEAR WEST SIDE 27 EAST GARFIELD PARK 27 WEST TOWN 27 NEAR WEST SIDE 27 HUMBOLDT PARK 27 EAST GARFIELD PARK 27 EAST GARFIELD PARK 27 EAST GARFIELD PARK 27 NEAR WEST SIDE 27 EAST GARFIELD PARK 27 WEAR WEST SIDE 27 EAST GARFIELD PARK 27 WEST TOWN 27 NEAR WEST SIDE 27 EAST GARFIELD PARK 27 WEST TOWN 27 NEAR WEST SIDE 27 EAST GARFIELD PARK 27 NEAR WEST SIDE | Unverified - Partially Verified - Unverified - Verified - Ve | 3/11/1965 - 7/9/2018 - 5/16/1966 2/27/1980 - 2/8/1982 - 12/27/1979 - 3/24/1982 - 8/6/1968 - 9/1/1971 - |
| 7-04-420-010-0000 6-13-108-043-0000 6-13-116-030-0000 6-02-330-029-0000 7-17-102-040-0000 6-13-109-040-0000 6-13-109-040-0000 6-13-109-040-0000 6-13-109-0000 6-13-2419-009-0000 6-13-2312-010-0000 6-13-2312-010-0000 6-13-3110-013-0000 7-07-409-039-0000 6-13-310-013-0000 7-07-409-039-0000 6-13-310-013-0000 7-07-409-039-0000 6-13-110-010-0000 6-13-110-010-0000 7-18-102-007-0000 6-13-110-010-0000 7-18-102-017-0000 6-13-104-018-0000 7-18-102-017-0000 6-13-104-018-0000 7-18-102-017-0000 6-13-104-018-0000 7-18-102-017-0000 6-13-104-018-0000 7-18-102-017-0000 6-13-104-018-0000 7-18-102-018-0000 7-18-102-018-0000 7-18-102-018-0000 7-18-102-018-0000 7-18-102-018-0000 7-18-102-018-0000 | 325 W WENDELL ST 2912 W WILCOX ST 2938 W JACKSON BLVD 832 N LAWNDALE AVE 1414 W MONROE ST 2813 W MONROE ST 468 N JEFFERSON ST 2559 W MAYPOLE AVE 18 N CAMPBELL AVE 943 N HOMAN AVE 3148 W LAKE ST 2514 W MADISON ST 2827 W MONROE ST 1816 W WALNUT ST 2914 W MADISON ST 1014 W ERIE ST 2601 W MAYPOLE AVE 2852 W ADAMS ST 1625 W WASHINGTON BLVD 2122 W MADISON ST 12948 W FIFTH AVE 2103 W MADISON ST 115 S CALIFORNIA AVE 1714 W ADAMS ST 115 S CALIFORNIA AVE 1714 W ADAMS ST | Owned by City | RT-4 RT-4 RS-3 RM-5 RT-4 DS-5 M1-1 M1-1 RS-3 M1-3 C2-2 RT-4 PMD 4 C1-2 B2-5 M1-1 RT-4 RM-5 RT-4 RT-4 RT-4 RT-4 RT-4 RT-4 RT-4 RT-4 | 27 EAST GARFIELD PARK 27 EAST GARFIELD PARK 27 HUMBOLDT PARK 27 HUMBOLDT PARK 27 NEAR WEST SIDE 27 EAST GARFIELD PARK 27 WEST TOWN 27 NEAR WEST SIDE 27 NEAR WEST SIDE 27 HUMBOLDT PARK 27 EAST GARFIELD PARK 27 NEAR WEST SIDE 27 EAST GARFIELD PARK 27 NEAR WEST SIDE 27 EAST GARFIELD PARK 27 NEAR WEST SIDE 27 EAST GARFIELD PARK 27 WEST TOWN 27 NEAR WEST SIDE 27 EAST GARFIELD PARK 27 WEST TOWN 27 NEAR WEST SIDE 27 EAST GARFIELD PARK 27 NEAR WEST SIDE | Unverified - Partially Verified - Unverified - Unverified - Unverified - Unverified - Partially Verified - Partial | 3/11/1965 - 7/9/2018 - 5/16/1966 - 2/27/1980 - 2/8/1982 - 12/27/1979 - 3/24/1982 - 8/6/1968 - 9/1/1971 - 7/31/1978 - |
| **P-04-420-010-0000 -i-13-116-030-0000 -i-13-116-030-0000 -i-13-108-030-029-0000 **P-17-102-040-0000 -i-13-109-046-0000 -i-13-109-046-0000 -i-12-419-009-0000 -i-12-427-056-0000 -i-12-427-056-0000 -i-12-427-041-0000 -i-12-427-041-0000 -i-13-109-013-0000 -i-12-430-010-0000 -i-13-109-013-0000 -i-13-111-021-0000 -i-13-109-013-0000 -i-13-111-021-0000 -i-13-109-013-0000 -i-13-111-021-0000 -i-13-109-013-0000 -i-13-109-013-0000 -i-13-109-013-0000 -i-13-109-013-0000 -i-13-109-013-0000 -i-13-109-013-0000 -i-13-109-013-0000 -i-13-111-021-0000 -i-13-109-013-0000 -i-13-111-021-0000 -i-13-111-021-0000 -i-13-111-021-0000 -i-13-111-021-0000 -i-13-111-021-0000 -i-13-111-021-0000 | 325 W WENDELL ST 2912 W WILCOX ST 2938 W JACKSON BLVD 832 N LAWNDALE AVE 1414 W MONROE ST 468 N JEFFERSON ST 2559 W MAYPOLE AVE 18 N CAMPBELL AVE 943 N HOMAN AVE 3148 W LAKE ST 2514 W MADISON ST 2827 W MONROE ST 1816 W WALNUT ST 2914 W MADISON ST 1014 W ENE ST 2601 W MAYPOLE AVE 2852 W ADAMS ST 1625 W WASHINGTON BLVD 2122 W MADISON ST 2948 W FIFTH AVE 2103 W MADISON ST 115 S CALIFORNIA AVE 1714 W ADAMS ST 210 S BELL AVE 2856 W ADAMS ST | Owned by City | RT-4 RT-4 RS-3 RM-5 RT-4 DS-5 M1-1 M1-1 RS-3 M1-3 C2-2 RT-4 PMD 4 C1-2 B2-5 M1-1 RT-4 RT-4 RT-4 RT-5 RT-4 B1-3 B3-2 C1-3 RM-5 RT-4 | 27 EAST GARFIELD PARK 27 EAST GARRIELD PARK 27 HAMBOLDT PARK 27 NEAR WEST SIDE 27 EAST GARRIELD PARK 27 NEAR WEST SIDE 27 EAST GARRIELD PARK 27 WEST TOWN 27 NEAR WEST SIDE 27 NEAR WEST SIDE 27 HAMBOLDT PARK 27 NEAR WEST SIDE 27 HAMBOLDT PARK 27 NEAR WEST SIDE 27 EAST GARFIELD PARK 27 NEAR WEST SIDE 27 EAST GARRIELD PARK 27 WEST TOWN 27 NEAR WEST SIDE 27 EAST GARRIELD PARK 27 NEAR WEST SIDE | Unverified - Partially Verified - Unverified - Unverified - Unverified - Partially Verified - | 3/11/1965 - 7/9/2018 - 5/16/1966 2/27/1980 - 2/8/1982 - 12/27/1979 - 3/24/1982 - 8/6/1968 - 9/1/1971 - |
| 7-05-412-005-0000 7-05-412-005-0000 6-13-116-030-0000 6-13-116-030-0000 6-13-116-030-0000 6-13-109-040-0000 6-13-109-040-0000 6-13-109-040-0000 6-13-109-040-0000 6-12-419-009-0000 6-12-419-009-0000 6-12-419-0000 6-12-419-0000 6-12-419-0010-0000 6-12-419-0010-0000 6-12-419-0010-0000 6-12-419-0010-0000 6-12-419-005-0000 6-12-419-005-0000 6-13-111-021-00000 7-18-102-0010-0000 7-18-102-0010-0000 7-18-102-0010-0000 7-18-102-0010-0000 7-18-101-00000 7-18-101-00000 7-18-101-00000 7-18-101-00000 7-18-101-00000 7-18-101-00000 7-18-101-00000 7-18-101-00000 7-18-101-00000 7-18-101-00000 7-18-101-00000 7-18-101-00000 7-18-101-00000 7-18-101-000000 7-18-101-000000 7-18-101-000000 7-18-101-0000000 7-18-101-0000000 7-18-101-00000000 7-18-101-00000000 7-18-101-000000000 7-18-101-0000000000000000000000000000000 | 325 W WENDELL ST 2912 W WILCOX ST 2938 W JACKSON BLVD 832 N LAWNDALE AVE 1414 W MONROE ST 2813 W MONROE ST 468 N JEFFERSON ST 2559 W MAYPOLE AVE 18 N CAMPBELL AVE 943 N HOMAN AVE 3148 W LAKE ST 2514 W MADISON ST 2827 W MONROE ST 1816 W WALNUT ST 2914 W MADISON ST 1014 W ERIE ST 2601 W MAYPOLE AVE 2852 W ADAMS ST 1625 W WASHINGTON BLVD 2122 W MADISON ST 12948 W FIFTH AVE 2103 W MADISON ST 115 S CALIFORNIA AVE 1714 W ADAMS ST 115 S CALIFORNIA AVE 1714 W ADAMS ST | Owned by City | RT-4 RT-4 RS-3 RM-5 RT-4 DS-5 M1-1 M1-1 RS-3 M1-3 C2-2 RT-4 PMD 4 C1-2 B2-5 M1-1 RT-4 RM-5 RT-4 RT-4 RT-4 RT-4 RT-4 RT-4 RT-4 RT-4 | 27 EAST GARFIELD PARK 27 EAST GARFIELD PARK 27 HUMBOLDT PARK 27 HUMBOLDT PARK 27 NEAR WEST SIDE 27 EAST GARFIELD PARK 27 WEST TOWN 27 NEAR WEST SIDE 27 NEAR WEST SIDE 27 HUMBOLDT PARK 27 EAST GARFIELD PARK 27 NEAR WEST SIDE 27 EAST GARFIELD PARK 27 NEAR WEST SIDE 27 EAST GARFIELD PARK 27 NEAR WEST SIDE 27 EAST GARFIELD PARK 27 WEST TOWN 27 NEAR WEST SIDE 27 EAST GARFIELD PARK 27 WEST TOWN 27 NEAR WEST SIDE 27 EAST GARFIELD PARK 27 NEAR WEST SIDE | Unverified - Partially Verified - Unverified - Unverified - Unverified - Unverified - Partially Verified - Partial | 3/11/1965 - 7/9/2018 - 5/16/1966 - 2/27/1980 - 2/8/1982 - 12/27/1979 - 3/24/1982 - 8/6/1968 - 9/1/1971 - 7/31/1978 - |

| 17-09-107-006-0000 | 460 N JEFFERSON ST | Owned by City - | DS-5 | 27 WEST TOWN | Partially Verified | 7/9/2018 - |
|------------------------------------------|----------------------------------------------|------------------------------------|---------------|------------------------------------------------|------------------------------------------|------------------------------|
| 17-18-102-020-0000 | 21 S LEAVITT ST 2920 W MADISON ST | Owned by City - Owned by City - | RM-5 C1-2 | 27 NEAR WEST SIDE 27 EAST GARFIELD PARK | Partially Verified - | 12/14/1072 |
| 16-12-330-037-0000 16-12-312-009-0000 | 3152 W LAKE ST | Owned by City - Owned by City - | C1-2 | 27 EAST GARFIELD PARK 27 EAST GARFIELD PARK | Partially Verified Partially Verified | 12/14/1973 - 12/14/1973 - |
| 16-12-323-006-0000 | 129 N MOZART ST | Owned by City - | M1-2 | 27 EAST GARFIELD PARK | Partially Verified | 4/13/1976 - |
| 16-13-108-006-0000 | 2955 W FIFTH AVE | Owned by City - | C1-2 | 27 EAST GARFIELD PARK | Partially Verified | 9/6/1977 - |
| 16-12-423-063-0000 | 2563 W WASHINGTON BLVD | Owned by City - | M1-1 | 27 NEAR WEST SIDE | Partially Verified | 7/27/1973 - |
| 16-02-330-002-0000 | 855 N RIDGEWAY AVE | Owned by City - | RS-3 | 27 HUMBOLDT PARK | Unverified - | = |
| 16-12-415-028-0000 | 2665 W LAKE ST | Owned by City - | M1-2 | 27 EAST GARFIELD PARK | Partially Verified | 12/6/1979 - |
| 17-09-107-005-0000 | 464 N JEFFERSON ST | Owned by City - | DS-5 | 27 WEST TOWN | Partially Verified | 7/9/2018 - |
| 17-04-420-022-0000 | 316 W OAK ST | Owned by City - | PD 477 | 27 NEAR NORTH SIDE | Partially Verified - | = |
| 16-12-314-025-0000 | 219 N SACRAMENTO BLVD | Owned by City - Owned by City - | M1-2 | 27 EAST GARFIELD PARK | Unverified - | - |
| 16-13-121-007-0000 16-02-324-001-0000 | 2943 W JACKSON BLVD 959 N MONTICELLO AVE | | RT-4 B1-1 | 27 EAST GARFIELD PARK 27 HUMBOLDT PARK | Unverified - | = |
| 16-02-324-001-0000 | 2922 W MADISON ST | Owned by City - Owned by City - | C1-2 | 27 EAST GARFIELD PARK | Unverified - Partially Verified | 10/5/1978 - |
| 16-11-411-067-0000 | 3328 W LAKE ST | Owned by City - | M1-3 | 28 EAST GARFIELD PARK | Unverified - | 10/3/1378 - |
| 16-10-411-021-0000 | 4040 W MAYPOLE AVE | Owned by City - | RT-4 | 28 WEST GARFIELD PARK | Verified | 5/13/2011 - |
| 16-11-410-034-0000 | 3428 W LAKE ST | Owned by City - | M1-3 | 28 EAST GARFIELD PARK | Unverified - | - |
| 16-11-411-010-0000 | 3337 W WALNUT ST | Owned by City - | RT-4 | 28 EAST GARFIELD PARK | Unverified - | = |
| 16-11-407-050-0000 | 3400 W WALNUT ST | Owned by City - | RT-4 | 28 EAST GARFIELD PARK | Unverified - | = |
| 16-10-405-036-0000 | 4220 W LAKE ST | Owned by City - | PMD 9 | 28 WEST GARFIELD PARK | Unverified - | - |
| 16-11-305-020-0000 | 254 N HARDING AVE | Owned by City - | M1-2 | 28 WEST GARFIELD PARK | Unverified - | - |
| 16-10-410-022-0000 | 4158 W MAYPOLE AVE | Owned by City - | RT-4 | 28 WEST GARFIELD PARK | Partially Verified | 5/9/1978 - |
| 16-11-411-062-0000 | 3344 W LAKE ST | Owned by City - | B3-3 | 28 EAST GARFIELD PARK | Unverified - | - |
| 16-11-411-064-0000 16-13-107-044-0000 | 3338 W LAKE ST 3116 W FIFTH AVE | Owned by City - | M1-3 C1-3 | 28 EAST GARFIELD PARK 28 EAST GARFIELD PARK | Unverified - Unverified - | = |
| 16-10-103-028-0000 | 4644 W HURON ST | Owned by City - Owned by City - | M1-1 | 28 AUSTIN | Unverified - | - |
| 16-13-329-032-0000 | 2920 W ROOSEVELT RD | Owned by City - | C1-3 | 28 NORTH LAWNDALE | Verified | 9/27/2000 - |
| 16-13-404-034-0000 | 2722 W LEXINGTON ST | Owned by City - | RT-4 | 28 EAST GARFIELD PARK | Unverified - | 5/27/2000 |
| 16-14-215-008-0000 | 3441 W FIFTH AVE | Owned by City - | PD 267 | 28 EAST GARFIELD PARK | Unverified - | - |
| 16-14-216-016-0000 | 3515 W FIFTH AVE | Owned by City - | B3-3 | 28 EAST GARFIELD PARK | Unverified - | - |
| 16-15-113-015-0000 | 4650 W GLADYS AVE | Owned by City - | RS-3 | 28 AUSTIN | Unverified - | = |
| 16-15-113-016-0000 | 4648 W GLADYS AVE | Owned by City - | RS-3 | 28 AUSTIN | Unverified - | - |
| 16-15-114-014-0000 | 4505 W ADAMS ST | Owned by City - | RT-4 | 28 WEST GARFIELD PARK | Unverified - | - |
| 16-15-116-001-0000 | 333 S CICERO AVE | Owned by City - | B3-2 | 28 AUSTIN | Unverified - | - |
| 16-16-205-019-0000 | 4849 W MONROE ST | Owned by City - | RS-3 | 28 AUSTIN | Unverified - | = |
| 16-14-219-011-0000 | 327 S HOMAN AVE | Owned by City - | RM-5 | 28 EAST GARFIELD PARK | Unverified - | - |
| 16-15-110-002-0000 | 4533 W WILCOX ST | Owned by City - | M1-2 | 28 WEST GARFIELD PARK | Unverified - | = |
| 16-16-211-020-0000 | 234 S CICERO AVE | Owned by City - Owned by City - | B3-2 RM-5 | 28 AUSTIN 28 WEST GARFIELD PARK | Unverified - Unverified - | = |
| 16-11-312-007-0000 16-12-328-009-0000 | 3843 W WASHINGTON BLVD 3133 W WARREN BLVD | Owned by City - | RM-5 | 28 EAST GARFIELD PARK | Unverified - | - |
| 16-11-414-033-0000 | 3322 W WARREN BLVD | Owned by City - | RM-5 | 28 EAST GARFIELD PARK | Partially Verified | 10/22/1979 - |
| 16-10-421-002-0000 | 131 N KARLOV AVE | Owned by City - | RT-4 | 28 WEST GARFIELD PARK | Unverified - | - |
| 16-11-308-010-0000 | 3837 W MAYPOLE AVE | Owned by City - | RM-5 | 28 WEST GARFIELD PARK | Partially Verified | 6/30/1976 - |
| 16-10-407-011-0000 | 4033 W CARROLL AVE | Owned by City - | M1-2 | 28 WEST GARFIELD PARK | Unverified - | - |
| 16-10-405-001-0000 | 4259 W CARROLL AVE | Owned by City - | RS-3 | 28 WEST GARFIELD PARK | Unverified - | = |
| 16-10-405-014-0000 | 4227 W CARROLL AVE | Owned by City - | RS-3 | 28 WEST GARFIELD PARK | Unverified - | - |
| 16-11-404-026-0000 | 3452 W FULTON BLVD | Owned by City - | RT-4 | 28 EAST GARFIELD PARK | Unverified - | - |
| 16-11-402-036-0000 | 3232 W CARROLL AVE | Owned by City - | M1-2 | 28 EAST GARFIELD PARK | Partially Verified | 12/15/1978 - |
| 16-14-208-022-0000 | 3500 W JACKSON BLVD | Owned by City - | RM-5 | 28 EAST GARFIELD PARK | Verified | 4/9/2001 - |
| 17-18-320-042-0000 | 2140 W OGDEN AVE | Owned by City Y | PD 30 | 28 NEAR WEST SIDE | Partially Verified - | - |
| 17-18-320-043-0000 | 2142 W OGDEN AVE 1350 S WASHTENAW AVE | Owned by City Y | PD 30 RT-4 | 28 NEAR WEST SIDE 28 NORTH LAWNDALE | Partially Verified - | - |
| 16-24-207-070-0000 16-15-124-006-0000 | 4447 W GLADYS AVE | Owned by City - Owned by City - | RT-4 | 28 WEST GARFIELD PARK | Unverified - Verified | 8/12/1985 - |
| 16-13-107-009-0000 | 3151 W MONROE ST | Owned by City - | RM-5 | 28 EAST GARFIELD PARK | Verified | 12/16/1974 - |
| 16-10-408-024-0000 | 4320 W MAYPOLE AVE | Owned by City - | RT-4 | 28 WEST GARFIELD PARK | Unverified - | 12/10/13/4 |
| 16-13-217-027-0000 | 2636 W GLADYS AVE | Owned by City - | M1-3 | 28 EAST GARFIELD PARK | Verified | 3/22/1991 - |
| 16-13-329-036-0000 | 2910 W ROOSEVELT RD | Owned by City - | C1-3 | 28 NORTH LAWNDALE | Verified | 11/9/1989 - |
| 16-09-424-002-0000 | 4853 W WEST END AVE | Owned by City - | RT-4 | 28 AUSTIN | Unverified - | = |
| 16-13-107-017-0000 | 3131 W MONROE ST | Owned by City - | RM-5 | 28 EAST GARFIELD PARK | Verified | 4/16/2001 - |
| 16-10-102-028-0000 | 4722 W HURON ST | Owned by City - | RS-3 | 28 AUSTIN | Unverified - | |
| 16-09-400-005-0000 | 5062 W LAKE ST | Owned by City - | PMD 9 | 28 AUSTIN | Partially Verified | 9/17/2003 - |
| 16-15-206-017-0000 16-13-412-017-0000 | 4119 W MONROE ST 2727 W POLK ST | Owned by City - | RT-4 RT-4 | 28 WEST GARFIELD PARK 28 EAST GARFIELD PARK | Verified Verified | 6/20/1997 - 5/25/1995 - |
| 16-15-218-022-0000 | 4158 W GLADYS AVE | Owned by City - Owned by City - | RT-4 | 28 WEST GARFIELD PARK | Verified | 9/17/2003 - |
| 16-09-400-002-0000 | 5108 W LAKE ST | Owned by City - | PMD 9 | 28 AUSTIN | Partially Verified | 12/18/2003 - |
| 16-13-328-027-0000 | 1136 S RICHMOND ST | Owned by City - | RT-4 | 28 NORTH LAWNDALE | Partially Verified | 8/31/1984 - |
| 16-13-102-014-0000 | 25 S WHIPPLE ST | Owned by City - | RT-4 | 28 EAST GARFIELD PARK | Unverified - | - |
| 16-13-102-024-0000 | 14 S SACRAMENTO BLVD | Owned by City - | RT-4 | 28 EAST GARFIELD PARK | Unverified - | = |
| 16-13-102-033-0000 | 32 S SACRAMENTO BLVD | Owned by City - | RT-4 | 28 EAST GARFIELD PARK | Unverified - | - |
| 16-13-330-024-0000 | 2846 W ROOSEVELT RD | Owned by City - | C1-3 | 28 NORTH LAWNDALE | Unverified - | - |
| 16-13-319-041-0000 | 912 S CALIFORNIA AVE | Owned by City - | C1-2 | 28 EAST GARFIELD PARK | Unverified - | = |
| 16-13-107-028-0000 | 3060 W FIFTH AVE | Owned by City - | RM-5 | 28 EAST GARFIELD PARK | Unverified - | - |
| 16-13-232-019-0000 16-13-101-028-0000 | 2538 W HARRISON ST 26 S WHIPPLE ST | Owned by City - Owned by City - | RT-4 RT-4 | 28 NEAR WEST SIDE 28 EAST GARFIELD PARK | Unverified - Unverified - | - |
| 16-13-328-026-0000 | 1132 S RICHMOND ST | Owned by City - | RT-4 | 28 NORTH LAWNDALE | Unverified - | |
| 16-13-102-010-0000 | 15 S WHIPPLE ST | Owned by City - | RT-4 | 28 EAST GARFIELD PARK | Unverified - | - - |
| 16-13-307-005-0000 | 2849 W FLOURNOY ST | Owned by City - | RT-4 | 28 EAST GARFIELD PARK | Unverified - | - |
| 16-13-307-006-0000 | 2845 W FLOURNOY ST | Owned by City - | RT-4 | 28 EAST GARFIELD PARK | Unverified - | - |
| 16-09-315-097-0000 | 131 N PINE AVE | Owned by City - | RT-4 | 28 AUSTIN | Verified | 10/5/2017 - |
| 16-15-206-031-0000 | 4138 W WILCOX ST | Owned by City - | RT-4 | 28 WEST GARFIELD PARK | Unverified - | - |
| 16-15-206-043-0000 | 4106 W WILCOX ST | Owned by City - | RT-4 | 28 WEST GARFIELD PARK | Unverified - | - |
| 16-14-108-003-0000 | 3933 W JACKSON BLVD | Owned by City - | RM-5 | 28 WEST GARFIELD PARK | Unverified - | - |
| 16-15-120-024-0000 | 325 S KILBOURN AVE | Owned by City - | RT-4 | 28 WEST GARFIELD PARK | Unverified - | = |
| 16-14-120-026-0000 16-15-129-005-0000 | 428 S CENTRAL PARK AVE 415 S KILBOURN AVE | Owned by City - | RS-3 RT-4 | 28 EAST GARFIELD PARK 28 WEST GARFIELD PARK | Unverified - | - |
| 16-13-114-004-0000 | 3059 W FIFTH AVE | Owned by City - Owned by City - | K1-4 C1-2 | 28 WEST GARFIELD PARK 28 EAST GARFIELD PARK | Unverified - Unverified - | - |
| 17-19-213-045-0000 | 1859 W HASTINGS ST | Owned by City - | PD 30 | 28 NEAR WEST SIDE | Verified | 10/14/1968 - |
| 16-11-410-030-0000 | 3440 W LAKE ST | Owned by City - | M1-3 | 28 EAST GARFIELD PARK | Unverified - | ,, -300 |
| 16-11-410-029-0000 | 3444 W LAKE ST | Owned by City - | M1-3 | 28 EAST GARFIELD PARK | Unverified - | - |
| 16-11-409-025-0000 | 3530 W LAKE ST | Owned by City - | M1-3 | 28 EAST GARFIELD PARK | Unverified - | - |
| 16-11-413-027-0000 | 3215 W MAYPOLE AVE | Owned by City - | RM-5 | 28 EAST GARFIELD PARK | Partially Verified | 8/6/1969 - |
| 16-11-411-012-0000 | 3333 W WALNUT ST | Owned by City - | RT-4 | 28 EAST GARFIELD PARK | Unverified - | - |
| 16-10-405-035-0000 | 4222 W LAKE ST | Owned by City - | PMD 9 | 28 WEST GARFIELD PARK | Unverified - | - |
| 16-11-306-009-0000 | 3862 W MAYPOLE AVE | Owned by City - | RM-5 | 28 WEST GARFIELD PARK | Unverified - | - |
| 16-11-411-063-0000 | 3342 W LAKE ST | Owned by City - | M1-3 | 28 EAST GARFIELD PARK | Unverified - | = |
| 16-11-411-065-0000 | 3336 W LAKE ST | Owned by City - | M1-3 | 28 EAST GARFIELD PARK | Unverified - | - |
| 16-09-402-009-0000 16-10-331-028-0000 | 4848 W LAKE ST 4430 W MADISON ST | Owned by City - Owned by City - | PMD 9 B3-2 | 28 AUSTIN 28 WEST GARFIELD PARK | Unverified - Unverified - | - |
| 16-10-331-028-0000 | 3322 W MAYPOLE AVE | Owned by City - | B3-2 RM-5 | 28 EAST GARFIELD PARK | Unverified - | - |
| 16-13-329-035-0000 | 2912 W ROOSEVELT RD | Owned by City - | C1-3 | 28 NORTH LAWNDALE | Verified | 1/12/1995 - |
| | | | | | | |
| | | | | | | |

| 16-15-113-019-0000 | 4640 W GLADYS AVE | Owned by City - | RS-3 | 28 AUSTIN | Unverified - | - |
|------------------------------------------|----------------------------------------------|------------------------------------|----------------|------------------------------------------------|------------------------------------------|----------------------------|
| 16-15-100-020-0000 | 4750 W MONROE ST | Owned by City - | RS-3 | 28 AUSTIN | Unverified - | Ē |
| 16-15-103-009-0000 | 4423 W MADISON ST | Owned by City - | B3-2 | 28 WEST GARFIELD PARK | Unverified - | Ē |
| 16-15-107-025-0000 16-11-415-012-0000 | 4458 W WILCOX ST 3321 W WARREN BLVD | Owned by City - Owned by City - | RT-4 RM-5 | 28 WEST GARFIELD PARK 28 EAST GARFIELD PARK | Unverified - Verified | 6/23/1999 - |
| 16-11-307-004-0000 | 3945 W MAYPOLE AVE | Owned by City - | B3-2 | 28 WEST GARFIELD PARK | Unverified - | -,, |
| 16-11-412-053-0000 | 3236 W MAYPOLE AVE | Owned by City - | RM-5 | 28 EAST GARFIELD PARK | Partially Verified | 7/9/2018 - |
| 16-11-305-025-0000 | 3936 W MAYPOLE AVE | Owned by City - | M1-2 | 28 WEST GARFIELD PARK | Unverified - | - |
| 16-11-400-001-0000 16-10-407-010-0000 | 353 N CENTRAL PARK AVE 4035 W CARROLL AVE | Owned by City - Owned by City - | RM-5 M1-2 | 28 EAST GARFIELD PARK 28 WEST GARFIELD PARK | Unverified - Unverified - | - |
| 16-10-405-010-0000 | 4235 W CARROLL AVE | Owned by City - | RS-3 | 28 WEST GARFIELD PARK | Unverified - | - |
| 16-10-405-013-0000 | 4229 W CARROLL AVE | Owned by City - | RS-3 | 28 WEST GARFIELD PARK | Unverified - | - |
| 16-10-405-019-0000 | 4213 W CARROLL AVE | Owned by City - | RS-3 | 28 WEST GARFIELD PARK | Unverified - | - |
| 16-10-401-027-0000 | 4238 W CARROLL AVE | Owned by City - | RS-3 | 28 WEST GARFIELD PARK | Unverified - | - |
| 16-10-401-035-0000 17-18-320-034-0000 | 4218 W CARROLL AVE 2130 W OGDEN AVE | Owned by City - Owned by City Y | RS-3 PD 30 | 28 WEST GARFIELD PARK 28 NEAR WEST SIDE | Unverified - Partially Verified - | - |
| 17-18-320-034-0000 | 2171 W BOWLER ST | Owned by City Y Owned by City Y | PD 30 | 28 NEAR WEST SIDE | Partially Verified - | |
| 16-11-411-016-0000 | 3325 W WALNUT ST | Owned by City - | RT-4 | 28 EAST GARFIELD PARK | Partially Verified | 3/24/1982 - |
| 16-24-207-007-0000 | 1245 S FAIRFIELD AVE | Owned by City - | RT-4 | 28 NORTH LAWNDALE | Verified | 10/3/1989 - |
| 16-11-408-065-0000 | 3300 W WALNUT ST | Owned by City - | RT-4 | 28 EAST GARFIELD PARK | Verified | 2/18/1986 - |
| 16-09-313-018-0000 16-12-324-046-0000 | 155 N LATROBE AVE 3535 W WASHINGTON BLVD | Owned by City - Owned by City - | RS-3 POS-1 | 28 AUSTIN 28 EAST GARFIELD PARK | Unverified - Verified | 7/29/1998 - |
| 16-12-324-046-0000 | 4607 W SUPERIOR ST | Owned by City - Owned by City - | M1-1 | 28 AUSTIN | Unverified - | 7/29/1998 - |
| 16-10-104-038-0000 | 4702 W ERIE ST | Owned by City - | RS-3 | 28 AUSTIN | Unverified - | - |
| 16-10-105-024-0000 | 4650 W ERIE ST | Owned by City - | M1-1 | 28 AUSTIN | Unverified - | - |
| 16-10-106-035-0000 | 601 N CICERO AVE | Owned by City - | B3-1 | 28 AUSTIN | Unverified - | - |
| 16-10-318-002-0000 | 167 N CICERO AVE | Owned by City - Owned by City - | B3-2 | 28 AUSTIN | Unverified - | - |
| 16-13-112-015-0000 16-15-203-029-0000 | 3150 W JACKSON BLVD 4024 W MONROE ST | Owned by City - | RM-5 RT-4 | 28 EAST GARFIELD PARK 28 WEST GARFIELD PARK | Unverified - Verified | 7/30/1979 - |
| 16-10-330-008-0000 | 4531 W WASHINGTON BLVD | Owned by City - | RT-4 | 28 WEST GARFIELD PARK | Verified | 3/19/1991 - |
| 16-13-323-011-0000 | 2834 W FILLMORE ST | Owned by City - | RT-4 | 28 NORTH LAWNDALE | Verified | 3/1/1973 - |
| 16-13-302-009-0000 | 2931 W HARRISON ST | Owned by City - | C1-2 | 28 EAST GARFIELD PARK | Unverified - | - |
| 16-13-217-036-0000 | 2610 W GLADYS AVE | Owned by City - | M1-3 | 28 EAST GARFIELD PARK | Unverified - | - |
| 16-13-323-024-0000 16-13-330-026-0000 | 1014 S CALIFORNIA AVE 2840 W ROOSEVELT RD | Owned by City - Owned by City - | C1-2 C1-3 | 28 NORTH LAWNDALE 28 NORTH LAWNDALE | Unverified - Verified | 7/31/1979 - |
| 16-13-328-022-0000 | 1122 S RICHMOND ST | Owned by City - | RT-4 | 28 NORTH LAWNDALE | Unverified - | 7/31/1979 - |
| 16-13-102-012-0000 | 21 S WHIPPLE ST | Owned by City - | RT-4 | 28 EAST GARFIELD PARK | Unverified - | - |
| 16-13-102-013-0000 | 23 S WHIPPLE ST | Owned by City - | RT-4 | 28 EAST GARFIELD PARK | Unverified - | - |
| 16-13-329-006-0000 | 1115 S RICHMOND ST | Owned by City - | RT-4 | 28 NORTH LAWNDALE | Unverified - | - |
| 16-15-220-025-0000 | 4350 W VAN BUREN ST | Owned by City - | RT-4 | 28 WEST GARFIELD PARK | Unverified - | Ē |
| 16-15-220-033-0000 16-15-132-020-0000 | 4332 W VAN BUREN ST 4452 W HARRISON ST | Owned by City - Owned by City - | RT-4 M1-2 | 28 WEST GARFIELD PARK 28 WEST GARFIELD PARK | Unverified - Unverified - | - |
| 16-15-132-048-0000 | 4442 W HARRISON ST | Owned by City - | C1-2 | 28 WEST GARFIELD PARK | Unverified - | - |
| 16-15-200-015-0000 | 4301 W MADISON ST | Owned by City - | B3-2 | 28 WEST GARFIELD PARK | Unverified - | = |
| 16-15-220-036-0000 | 4320 W VAN BUREN ST | Owned by City - | RT-4 | 28 WEST GARFIELD PARK | Unverified - | - |
| 16-15-222-024-0000 | 4154 W VAN BUREN ST | Owned by City - | RT-4 | 28 WEST GARFIELD PARK | Unverified - | - |
| 16-13-309-003-0000 16-15-203-021-0000 | 3055 W LEXINGTON ST 4046 W MONROE ST | Owned by City - Owned by City - | RT-4 RT-4 | 28 EAST GARFIELD PARK 28 WEST GARFIELD PARK | Unverified - Unverified - | - |
| 16-13-120-027-0000 | 3012 W VAN BUREN ST | Owned by City - | C1-3 | 28 EAST GARFIELD PARK | Unverified - | - |
| 16-10-103-035-0000 | 4624 W HURON ST | Owned by City - | M1-1 | 28 AUSTIN | Unverified - | - |
| 16-13-404-017-0000 | 2715 W FLOURNOY ST | Owned by City - | RT-4 | 28 EAST GARFIELD PARK | Unverified - | - |
| 16-14-401-060-0000 | 4401 W HARRISON ST | Owned by City - | RT-4 | 28 WEST GARFIELD PARK | Unverified - | - |
| 16-13-303-022-0000 16-15-218-024-0000 | 2858 W FLOURNOY ST 4150 W GLADYS AVE | Owned by City - Owned by City - | RT-4 RT-4 | 28 EAST GARFIELD PARK 28 WEST GARFIELD PARK | Unverified - Unverified - | - |
| 17-19-213-020-0000 | 1809 W HASTINGS ST | Owned by City - | PD 30 | 28 NEAR WEST SIDE | Verified | 5/2/1973 - |
| 16-14-105-028-0000 | 148 S HAMLIN BLVD | Owned by City - | RM-5 | 28 WEST GARFIELD PARK | Verified | 4/15/1976 - |
| 16-14-208-008-0000 | 3527 W ADAMS ST | Owned by City - | RT-4 | 28 EAST GARFIELD PARK | Verified | 11/9/1989 - |
| 16-13-331-030-0000 | 1140 S CALIFORNIA AVE | Owned by City - | C1-2 | 28 NORTH LAWNDALE | Verified | 10/7/1988 - |
| 16-11-411-069-0000 16-10-411-027-0000 | 3318 W LAKE ST 4026 W MAYPOLE AVE | Owned by City - Owned by City - | M1-3 RT-4 | 28 EAST GARFIELD PARK 28 WEST GARFIELD PARK | Verified Partially Verified | 7/21/1999 - 3/20/1973 - |
| 16-11-410-033-0000 | 3434 W LAKE ST | Owned by City - | M1-3 | 28 EAST GARFIELD PARK | Unverified - | 3/20/19/3 - |
| 16-11-411-011-0000 | 3335 W WALNUT ST | Owned by City - | RT-4 | 28 EAST GARFIELD PARK | Unverified - | - |
| 16-11-407-025-0000 | 3401 W FULTON BLVD | Owned by City - | RT-4 | 28 EAST GARFIELD PARK | Partially Verified | 5/9/1978 - |
| 16-10-405-039-0000 | 4210 W LAKE ST | Owned by City - | PMD 9 | 28 WEST GARFIELD PARK | Unverified - | - |
| 16-10-405-034-0000 | 4232 W LAKE ST 3238 W MAYPOLE AVE | Owned by City - Owned by City - | PMD 9 RM-5 | 28 WEST GARFIELD PARK | Unverified - Partially Verified | 2/7/1969 - |
| 16-11-412-052-0000 16-11-411-076-0000 | 3210 W LAKE ST | Owned by City - | C1-3 | 28 EAST GARFIELD PARK 28 EAST GARFIELD PARK | Unverified - | 2/1/1909 - |
| 16-13-107-038-0000 | 3132 W FIFTH AVE | Owned by City - | C1-3 | 28 EAST GARFIELD PARK | Verified | 6/12/2001 - |
| 16-13-107-047-0000 | 3110 W FIFTH AVE | Owned by City - | C1-3 | 28 EAST GARFIELD PARK | Unverified - | - |
| 16-15-115-030-0000 | 4440 W JACKSON BLVD | Owned by City - | RT-4 | 28 WEST GARFIELD PARK | Unverified - | - |
| 16-15-100-018-0000 16-16-207-023-0000 | 4756 W MONROE ST 5030 W QUINCY ST | Owned by City - | B3-2 RT-4 | 28 AUSTIN 28 AUSTIN | Unverified - Unverified - | - |
| 16-11-415-021-0000 | 3251 W WARREN BLVD | Owned by City - Owned by City - | RM-5 | 28 EAST GARFIELD PARK | Verified - | 6/23/1999 - |
| 16-11-310-044-0000 | 3812 W WASHINGTON BLVD | Owned by City - | RM-5 | 28 WEST GARFIELD PARK | Unverified - | - |
| 16-11-310-020-0000 | 128 N HAMLIN BLVD | Owned by City - | RM-6 | 28 WEST GARFIELD PARK | Partially Verified | 6/18/1980 - |
| 16-10-420-044-0000 | 4111 W WEST END AVE | Owned by City - | RT-4 | 28 WEST GARFIELD PARK | Partially Verified | 1/29/1975 - |
| 16-11-308-025-0000 16-11-412-050-0000 | 3850 W WEST END AVE 3242 W MAYPOLE AVE | Owned by City - Owned by City - | RM-5 RM-5 | 28 WEST GARFIELD PARK 28 EAST GARFIELD PARK | Partially Verified Partially Verified | 6/18/1980 - 7/9/2018 - |
| 16-24-207-032-0000 | 2720 W 14TH ST | Owned by City - | PD 49 | 28 NORTH LAWNDALE | Unverified - | |
| 16-10-406-017-0000 | 4119 W CARROLL AVE | Owned by City - | RS-3 | 28 WEST GARFIELD PARK | Unverified - | = |
| 16-10-405-002-0000 | 4257 W CARROLL AVE | Owned by City - | RS-3 | 28 WEST GARFIELD PARK | Unverified - | - |
| 16-10-405-024-0000 | 4201 W CARROLL AVE | Owned by City - | RS-3 | 28 WEST GARFIELD PARK | Unverified - | - |
| 16-10-402-023-0000 16-10-403-020-0000 | 4136 W CARROLL AVE 4048 W CARROLL AVE | Owned by City - Owned by City - | RS-3 RS-3 | 28 WEST GARFIELD PARK 28 WEST GARFIELD PARK | Unverified - Unverified - | |
| 16-11-402-007-0000 | 3348 W CARROLL AVE | Owned by City - | M1-2 | 28 EAST GARFIELD PARK | Partially Verified | 11/9/1989 - |
| 17-19-213-007-0000 | 1841 W HASTINGS ST | Owned by City - | PD 30 | 28 NEAR WEST SIDE | Verified | 8/6/1969 - |
| 16-10-422-011-0000 | 4350 W MADISON ST | Owned by City - | B3-2 | 28 WEST GARFIELD PARK | Unverified - | Ē |
| 16-24-207-035-0000 | 1353 S FAIRFIELD AVE | Owned by City - | PD 49 PD 30 | 28 NORTH LAWNDALE | Unverified - Partially Verified - | - |
| 17-18-320-044-0000 16-10-331-012-0000 | 2144 W OGDEN AVE 4423 W WASHINGTON BLVD | Owned by City Y Owned by City - | PD 30 RT-4 | 28 NEAR WEST SIDE 28 WEST GARFIELD PARK | Partially Verified - Verified | 11/17/1999 - |
| 16-24-201-004-0000 | 2713 W ROOSEVELT RD | Owned by City - | C2-2 | 28 NORTH LAWNDALE | Verified | 5/3/1988 - |
| 17-17-325-007-0000 | 1439 W TAYLOR ST | Owned by City - | B3-2 | 28 NEAR WEST SIDE | Verified | 2/14/1987 - |
| 16-09-424-001-0000 | 4857 W WEST END AVE | Owned by City - | RT-4 | 28 AUSTIN | Unverified - | - |
| 16-09-424-005-0000 | 4941 W WEST END AVE | Owned by City - | RT-4 | 28 AUSTIN | Unverified - | |
| 16-13-107-039-0000 16-11-305-024-0000 | 3130 W FIFTH AVE 3938 W MAYPOLE AVE | Owned by City - Owned by City - | C1-3 M1-2 | 28 EAST GARFIELD PARK 28 WEST GARFIELD PARK | Verified Partially Verified - | 6/11/2006 - |
| 16-13-112-011-0000 | 217 S KEDZIE AVE | Owned by City - | RM-5 | 28 EAST GARFIELD PARK | Unverified - | - - |
| 16-09-405-020-0000 | 4819 W LAKE ST | Owned by City - | C1-2 | 28 AUSTIN | Unverified - | ē |
| 16-15-217-038-0000 | 4218 W GLADYS AVE | Owned by City - | RT-4 | 28 WEST GARFIELD PARK | Verified | 3/26/1991 - |
| 16-11-411-051-0000 16-09-324-013-0000 | 3209 W WALNUT ST 33 N LATROBE AVE | Owned by City - Owned by City - | B3-2 RT-4 | 28 EAST GARFIELD PARK 28 AUSTIN | Verified Unverified - | 3/24/1982 - |
| 79-03-354-013-0000 | 33 IN EATTHODE AVE | Switca by City - | 11.174 | 25 AUSTIN | Silvernieu - | - |

| 16-13-235-007-0000 16-13-102-031-0000 16-13-217-026-0000 | | | | | | |
|------------------------------------------------------------------------------------------------------------------------------------------------------------------------------------------------------------------------------------------------------------------------------------------------------------------------------------------------------------------------------------------------------------------------------------------------------------------------------------------------------------------------------------------------------------------------------------------------------------------------------------------------------------------------------------------------------------------------------------------------------------------------------------------------------------------------------------------------------------------------------------------------------------------------------------------------------------------------------------------------------------------------------------------------------------------------------------------------------------------------------------------------------------------------------------------------------------------------------------------------------------------------|--------------------------------------------------------------------------------------------------------------------------------------------------------------------------------------------------------------------------------------------------------------------------------------------------------------------------------------------------------------------------------------------------------------------------------------------------------------------------------------------------------------------------------------------------------------------------------------------------------------------------------------------------------------------------------------------------------------------------------------------------------------------------------------------------------------------------------------------------------------------------------------------------------------------------------------------------------------------------------------------------------------------------------------------------------------------------------------------------------------------------------------------------------------------------------------------------------------------------------------------------------------------------------------------------------------------------------------------------------------------------------------------------------------------------------------------------------------------------------------------------------------------------------------------------------------------------------------------------------------------------------------------------------------------------------------------------------------------------------------------------------------------------------------------------------------------------------------------------------------------------------------------------------------------------------------------------------------------------------------------------------------------------------------------------------------------------------------------------------------------------------|---------------------------------------------------------------------------------------------------------------------------------------------------------------------------------------------------------------------------------------------------------------------------------------------------------------------------------------------------------------------------------------------------------------------------------------------------------------------------------------------------------------------------------------------------------------------------------------------------------------------------------------------------------------------------------------------------------------------------------------------------------------------------------------------------------------------------------------------------------------------------------------------------------------------------------------------------------------------------------------------------------------------------------------------------------------------------------------------------------------------------------------------------------------------------------------------------------------------------------------------------------------------------------------------------------------------------------|-----------------------------------------------------------------------------------------------------------------------------------------------------------------------------------|--------------------------------------------------------------------------------------------------------------------------------------------------------------------------------------------------------------------------------------------------------------------------------------------------------------------------------------------------------------------------------------------------------------------------------------------------------------------------------------------------------------------------------------------------------------------------------------------------------------------------------------------------------------------------------------------------------------------------------------------------------------------------------------------------------------------------------------------------------------------------------------------------------------------------------------------------------------------------------------------------------------------------------------------------------------------------------------------------------------------------------------------------------------------------------------------------------------------------------------------------------------------------------------------------------------------------------------------------------------------------------------------------------------------------------------------------------------------------------------------------------------------------------------------------------------------------------------------------------------------------------------------------------------------------------------------------------------------------------------------------------------------------------------------------------------------------------------------------------------------------------------------------------------------------------------------------------------------------------------------------------------------------------------------------------------------------------------------------------------------------------|------------------------------------------------------------------------------------------------------------------------------------------------------------------------------------------------------------------------------------------------------------------------------------------------------------------------------------------------------------------------------------------------------------------------------------------------------------------------------------------------------------------------------------------------------------------------------------------------------------------------------------------------------------------------------------------------------------------------------------------------------------------------------------------------------------------------------------------------------------------------------|--------------|
| 16-13-217-026-0000 | 515 S CALIFORNIA AVE | Owned by City - | B3-3 | 28 EAST GARFIELD PARK | Unverified | = = |
| | 28 S SACRAMENTO BLVD | Owned by City - | RT-4 | 28 EAST GARFIELD PARK | Unverified | - |
| 46 43 336 030 0000 | 2644 W GLADYS AVE | Owned by City - | M1-3 | 28 EAST GARFIELD PARK | Unverified | - |
| 16-13-326-039-0000 | 3046 W ROOSEVELT RD | Owned by City - | C1-3 | 28 NORTH LAWNDALE | Unverified | - |
| 16-13-327-002-0000 | 1105 S WHIPPLE ST | Owned by City - | RT-4 | 28 NORTH LAWNDALE | Unverified | _ |
| 16-13-107-018-0000 | 3129 W MONROE ST | Owned by City - | RM-5 | 28 EAST GARFIELD PARK | Unverified | |
| 16-13-107-052-0000 | 3074 W FIFTH AVE | Owned by City - | C1-3 | 28 EAST GARFIELD PARK | Unverified | |
| 16-13-107-052-0000 | | | | | | |
| | 3074 W FIFTH AVE | Owned by City | C1-3 | 28 EAST GARFIELD PARK | Unverified | - |
| 16-13-101-004-0000 | 3033 W MADISON ST | Owned by City - | B3-3 | 28 EAST GARFIELD PARK | Unverified | - |
| 16-15-132-050-0000 | 4430 W HARRISON ST | Owned by City - | C1-2 | 28 WEST GARFIELD PARK | Unverified | - |
| 16-15-223-027-0000 | 4046 W VAN BUREN ST | Owned by City - | RT-4 | 28 WEST GARFIELD PARK | Unverified | - |
| 16-13-404-013-0000 | 2725 W FLOURNOY ST | Owned by City - | RT-4 | 28 EAST GARFIELD PARK | Unverified | - |
| 16-14-106-011-0000 | 3901 W ADAMS ST | Owned by City - | RM-5 | 28 WEST GARFIELD PARK | Unverified | - |
| 16-15-210-037-0000 | 4118 W ADAMS ST | Owned by City - | RT-4 | 28 WEST GARFIELD PARK | Unverified | _ |
| 16-15-214-024-0000 | 4156 W JACKSON BLVD | Owned by City - | RT-4 | 28 WEST GARFIELD PARK | Unverified | |
| | 4328 W GLADYS AVE | | | | | |
| 16-15-216-033-0000 | | Owned by City - | RT-4 | 28 WEST GARFIELD PARK | Unverified | - |
| 16-13-303-026-0000 | 2848 W FLOURNOY ST | Owned by City - | RT-4 | 28 EAST GARFIELD PARK | Unverified | - |
| 16-15-120-034-0000 | 4424 W GLADYS AVE | Owned by City - | RT-4 | 28 WEST GARFIELD PARK | Unverified | - |
| 16-15-123-019-0000 | 4534 W VAN BUREN ST | Owned by City - | RT-4 | 28 WEST GARFIELD PARK | Unverified | - |
| 16-15-124-044-0000 | 352 S KOSTNER AVE | Owned by City - | RT-4 | 28 WEST GARFIELD PARK | Unverified | _ |
| 16-13-114-005-0000 | 3057 W FIFTH AVE | Owned by City - | C1-2 | 28 EAST GARFIELD PARK | Unverified | |
| 17-19-213-008-0000 | 1837 W HASTINGS ST | Owned by City - | PD 30 | 28 NEAR WEST SIDE | Verified | 2/7/1969 - |
| | | | | | | |
| 16-10-410-023-0000 | 357 N KARLOV AVE | Owned by City - | RS-3 | 28 WEST GARFIELD PARK | Partially Verified | 5/9/1978 - |
| 16-10-409-028-0000 | 4212 W MAYPOLE AVE | Owned by City - | RT-4 | 28 WEST GARFIELD PARK | Partially Verified | 9/25/1972 - |
| 16-11-410-036-0000 | 3416 W LAKE ST | Owned by City - | M1-3 | 28 EAST GARFIELD PARK | Unverified | - |
| 16-11-410-031-0000 | 3438 W LAKE ST | Owned by City - | M1-3 | 28 EAST GARFIELD PARK | Unverified | - |
| 16-10-411-002-0000 | 4049 W LAKE ST | Owned by City - | PMD 9 | 28 WEST GARFIELD PARK | Unverified | - |
| 16-11-410-016-0000 | 3423 W WALNUT ST | Owned by City - | RT-4 | 28 EAST GARFIELD PARK | Unverified | _ |
| 16-10-406-032-0000 | 4136 W LAKE ST | Owned by City - | PMD 9 | 28 WEST GARFIELD PARK | Verified | 4/2/1984 - |
| 16-10-405-040-0000 | 4208 W LAKE ST | | PMD 9 | 28 WEST GARFIELD PARK | Unverified | 4/2/1304 |
| | | | | | | - |
| 16-11-402-034-0000 | 3236 W CARROLL AVE | Owned by City - | M1-2 | 28 EAST GARFIELD PARK | Unverified | - |
| 16-11-310-008-0000 | 3845 W WEST END AVE | Owned by City - | RM-5 | 28 WEST GARFIELD PARK | Partially Verified | 10/3/1985 - |
| 16-11-412-034-0000 | 3332 W MAYPOLE AVE | Owned by City - | RM-5 | 28 EAST GARFIELD PARK | Unverified | |
| 16-11-408-066-0000 | 3264 W WALNUT ST | Owned by City - | RT-4 | 28 EAST GARFIELD PARK | Unverified | |
| 16-10-405-042-0000 | 4204 W LAKE ST | Owned by City - | PMD 9 | 28 WEST GARFIELD PARK | Unverified | _ |
| | 3346 W CARROLL AVE | | | 28 EAST GARFIELD PARK | | - |
| 16-11-402-008-0000 | | Owned by City - | M1-2 | | Unverified | |
| 16-13-329-033-0000 | 2918 W ROOSEVELT RD | Owned by City - | C1-3 | 28 NORTH LAWNDALE | Verified | 11/30/1999 - |
| 16-13-329-037-0000 | 2908 W ROOSEVELT RD | Owned by City - | C1-3 | 28 NORTH LAWNDALE | Verified | 10/25/1999 - |
| 16-11-305-021-0000 | 3944 W MAYPOLE AVE | Owned by City - | M1-2 | 28 WEST GARFIELD PARK | Unverified | - |
| 16-24-209-046-0000 | 2606 W OGDEN AVE | Owned by City - | PD 1430 | 28 NORTH LAWNDALE | Partially Verified | _ |
| 16-15-113-004-0000 | 4647 W JACKSON BLVD | Owned by City - | RS-3 | 28 AUSTIN | Unverified | |
| | | | | 28 WEST GARFIELD PARK | | |
| 16-15-115-008-0000 | 4441 W ADAMS ST | Owned by City - | RT-4 | | Unverified | - |
| 16-15-101-020-0000 | 4634 W MONROE ST | Owned by City - | RS-3 | 28 AUSTIN | Unverified | - |
| 16-16-202-048-0000 | 16 S CICERO AVE | Owned by City - | B3-2 | 28 AUSTIN | Unverified | - |
| 16-15-106-016-0000 | 4507 W MONROE ST | Owned by City - | RT-4 | 28 WEST GARFIELD PARK | Unverified | |
| 16-15-500-016-0000 | 614 S KILBOURN AVE | Owned by City - | M1-2 | 28 WEST GARFIELD PARK | Unverified | _ |
| 16-15-103-003-0000 | 4453 W MADISON ST | Owned by City - | B3-2 | 28 WEST GARFIELD PARK | Verified | 12/6/1979 - |
| | 4008 W MADISON ST | | B1-3 | 28 WEST GARFIELD PARK | Unverified | 12/0/13/3 |
| 16-10-425-029-0000 | | Owned by City - | | | | |
| 16-11-415-016-0000 | 3301 W WARREN BLVD | Owned by City - | RM-5 | 28 EAST GARFIELD PARK | Verified | 8/20/1981 - |
| 16-11-310-007-0000 | 3849 W WEST END AVE | Owned by City - | RM-5 | 28 WEST GARFIELD PARK | Partially Verified | 10/3/1985 - |
| 16-11-308-023-0000 | 3854 W WEST END AVE | Owned by City - | RM-5 | 28 WEST GARFIELD PARK | Verified | 11/5/1999 - |
| 16-10-414-021-0000 | 4205 W MAYPOLE AVE | Owned by City - | RT-4 | 28 WEST GARFIELD PARK | Unverified | - |
| 16-10-416-023-0000 | 212 N KEYSTONE AVE | Owned by City - | RT-4 | 28 WEST GARFIELD PARK | Verified | 3/13/2018 - |
| 16-10-406-001-0000 | 4159 W CARROLL AVE | Owned by City - | RS-3 | 28 WEST GARFIELD PARK | Unverified | -,, |
| | | | | | | |
| 16-10-407-004-0000 | 4051 W CARROLL AVE | Owned by City - | RS-3 | 28 WEST GARFIELD PARK | Unverified | - |
| 16-10-405-003-0000 | 4255 W CARROLL AVE | Owned by City - | RS-3 | 28 WEST GARFIELD PARK | Unverified | - |
| 16-10-405-015-0000 | 4225 W CARROLL AVE | Owned by City - | RS-3 | 28 WEST GARFIELD PARK | t to a constitue of | |
| 46 40 403 030 0000 | | Owned by City - | | 20 WEST GARTIELD FARK | Unverified | - |
| 16-10-402-030-0000 | 4118 W CARROLL AVE | | RS-3 | 28 WEST GARFIELD PARK | Unverified | |
| 17-18-320-067-0000 | 4118 W CARROLL AVE 2128 W OGDEN AVE | Owned by City - | | 28 WEST GARFIELD PARK | Unverified | |
| 17-18-320-067-0000 | 2128 W OGDEN AVE | Owned by City - Owned by City Y | PD 30 | 28 WEST GARFIELD PARK 28 NEAR WEST SIDE | Unverified Partially Verified | |
| 17-18-320-067-0000 17-18-320-030-0000 | 2128 W OGDEN AVE 2126 W OGDEN AVE | Owned by City - Owned by City Y Owned by City Y | PD 30 PD 30 | 28 WEST GARFIELD PARK 28 NEAR WEST SIDE 28 NEAR WEST SIDE | Unverified Partially Verified Partially Verified | |
| 17-18-320-067-0000 17-18-320-030-0000 17-18-320-039-0000 | 2128 W OGDEN AVE 2126 W OGDEN AVE 2134 W OGDEN AVE | Owned by City - Owned by City Y Owned by City Y Owned by City Y | PD 30 PD 30 PD 30 | 28 WEST GARFIELD PARK 28 NEAR WEST SIDE 28 NEAR WEST SIDE 28 NEAR WEST SIDE | Unverified Partially Verified Partially Verified Partially Verified | |
| 17-18-320-067-0000 17-18-320-030-0000 17-18-320-039-0000 16-10-403-017-0000 | 2128 W OGDEN AVE 2126 W OGDEN AVE 2134 W OGDEN AVE 4054 W CARROLL AVE | Owned by City - Owned by City Y Owned by City Y Owned by City Y Owned by City - | PD 30 PD 30 PD 30 RS-3 | 28 WEST GARFIELD PARK 28 NEAR WEST SIDE 28 NEAR WEST SIDE 28 NEAR WEST SIDE 28 WEST GARFIELD PARK | Unverified Partially Verified Partially Verified Partially Verified Verified | |
| 17-18-320-067-0000 17-18-320-030-0000 17-18-320-039-0000 | 2128 W OGDEN AVE 2126 W OGDEN AVE 2134 W OGDEN AVE 4054 W CARROLL AVE 44 N LATROBE AVE | Owned by City - Owned by City Y Owned by City Y Owned by City Y Owned by City - Owned by City - | PD 30 PD 30 PD 30 RS-3 RS-3 | 28 WEST GARFIELD PARK 28 NEAR WEST SIDE 28 NEAR WEST SIDE 28 NEAR WEST SIDE | Unverified Partially Verified Partially Verified Partially Verified Verified Verified | |
| 17-18-320-067-0000 17-18-320-030-0000 17-18-320-039-0000 16-10-403-017-0000 | 2128 W OGDEN AVE 2126 W OGDEN AVE 2134 W OGDEN AVE 4054 W CARROLL AVE | Owned by City - Owned by City Y Owned by City Y Owned by City Y Owned by City - | PD 30 PD 30 PD 30 RS-3 | 28 WEST GARFIELD PARK 28 NEAR WEST SIDE 28 NEAR WEST SIDE 28 NEAR WEST SIDE 28 WEST GARFIELD PARK | Unverified Partially Verified Partially Verified Partially Verified Verified | |
| 17-18-320-067-0000 17-18-320-030-0000 17-18-320-039-0000 16-10-403-017-0000 16-09-323-022-0000 | 2128 W OGDEN AVE 2126 W OGDEN AVE 2134 W OGDEN AVE 4054 W CARROLL AVE 44 N LATROBE AVE | Owned by City - Owned by City Y Owned by City Y Owned by City Y Owned by City - Owned by City - | PD 30 PD 30 PD 30 RS-3 RS-3 | 28 WEST GARFIELD PARK 28 NEAR WEST SIDE 28 NEAR WEST SIDE 28 NEAR WEST SIDE 28 WEST GARFIELD PARK 28 AUSTIN | Unverified Partially Verified Partially Verified Partially Verified Verified Verified | |
| 17-18-320-067-0000 17-18-320-030-0000 17-18-320-039-0000 16-10-403-017-0000 16-09-323-022-0000 16-09-313-004-0000 16-09-416-023-0000 | 2128 W OGDEN AVE 2126 W OGDEN AVE 2134 W OGDEN AVE 4054 W CARROLL AVE 44 N LATROBE AVE 223 N LATROBE AVE 152 N LAPORTE AVE | Owned by City - Owned by City Y Owned by City Y Owned by City Y Owned by City - | PD 30 PD 30 PD 30 RS-3 RS-3 RS-3 RT-4 | 28 WEST GARFIELD PARK 28 NEAR WEST SIDE 28 NEAR WEST SIDE 28 NEAR WEST SIDE 28 WEST GARFIELD PARK 28 AUSTIN 28 AUSTIN 28 AUSTIN | Unverified Partially Verified Partially Verified Partially Verified Verified Verified Unverified Unverified | |
| 17-18-320-067-0000 17-18-320-030-0000 17-18-320-039-0000 16-10-403-017-0000 16-09-323-022-0000 16-09-313-004-0000 16-09-416-023-0000 16-10-100-036-0000 | 2128 W OGDEN AVE 2126 W OGDEN AVE 2134 W OGDEN AVE 4054 W CARROLL AVE 44 N LATROBE AVE 223 N LATROBE AVE 152 N LAPORTE AVE 4700 W SUPERIOR ST | Owned by City - Owned by City Y Owned by City Y Owned by City - | PD 30 PD 30 PD 30 RS-3 RS-3 RS-3 RT-4 RS-3 | 28 WEST GARFIELD PARK 28 NEAR WEST SIDE 28 NEAR WEST SIDE 28 NEAR WEST SIDE 28 WEST GARFIELD PARK 28 AUSTIN 28 AUSTIN 28 AUSTIN 28 AUSTIN 28 AUSTIN | Unverified Partially Verified Partially Verified Partially Verified Verified Verified Unverified Unverified Unverified | |
| 17-18-320-067-0000 17-18-320-030-0000 15-18-320-039-0000 16-10-403-017-0000 16-09-323-022-0000 16-09-313-004-0000 16-10-100-036-0000 16-10-105-001-0000 | 2128 W OGDEN AVE 2126 W OGDEN AVE 2134 W OGDEN AVE 4054 W CARROLL AVE 44 N LATROBE AVE 223 N LATROBE AVE 152 N LAPORTE AVE 4700 W SUPERIOR ST 4655 W HURON ST | Owned by City - Owned by City Y Owned by City Y Owned by City Y Owned by City - | PD 30 PD 30 PD 30 RS-3 RS-3 RS-3 RT-4 RS-3 M1-1 | 28 WEST GARFIELD PARK 28 NEAR WEST SIDE 28 NEAR WEST SIDE 28 NEAR WEST SIDE 28 WEST GARRIELD PARK 28 AUSTIN | Unverified Partially Verified Partially Verified Partially Verified Verified Verified Unverified Unverified Unverified Unverified Unverified Unverified | |
| 17-18-320-067-0000 17-18-320-030-0000 17-18-320-039-0000 16-10-403-017-0000 16-09-323-022-0000 16-09-313-004-0000 16-09-416-023-0000 16-10-100-036-0000 16-10-100-0010000 16-10-106-009-0000 | 2128 W OGDEN AVE 2126 W OGDEN AVE 2134 W OGDEN AVE 4054 W CARROLL AVE 44 N LATROBE AVE 223 N LATROBE AVE 152 N LAPORTE AVE 4700 W SUPERIOR ST 4655 W HURON ST 4735 W ERIE ST | Owned by City - Owned by City Y Owned by City Y Owned by City Y Owned by City - | PD 30 PD 30 PD 30 RS-3 RS-3 RS-3 RT-4 RS-3 M1-1 RS-3 | 28 WEST GARFIELD PARK 28 NEAR WEST SIDE 28 NEAR WEST SIDE 28 NEAR WEST SIDE 28 WEST GARFIELD PARK 28 AUSTIN | Unverified Partially Verified Partially Verified Partially Verified Verified Verified Unverified Unverified Unverified Unverified Unverified Unverified Unverified | |
| 17-18-320-067-0000 17-18-320-030-0000 17-18-320-039-0000 16-10-403-017-0000 16-09-323-022-0000 16-09-313-004-0000 16-10-100-036-0000 16-10-105-001-00000 16-10-106-009-0000 16-10-106-009-0000 | 2128 W OGDEN AVE 2126 W OGDEN AVE 2134 W OGDEN AVE 4054 W CARROLL AVE 44 N LATROBE AVE 223 N LATROBE AVE 152 N LAPORTE AVE 4700 W SUPERIOR ST 4655 W HURON ST 4735 W ERIE ST 4733 W ERIE ST | Owned by City - Owned by City Y Owned by City Y Owned by City Y Owned by City - | PD 30 PD 30 PD 30 RS-3 RS-3 RS-3 RT-4 RS-3 M1-1 RS-3 RS-3 | 28 WEST GARFIELD PARK 28 NEAR WEST SIDE 28 NEAR WEST SIDE 28 NEAR WEST SIDE 28 WEST GARFIELD PARK 28 AUSTIN | Unverified Partially Verified Partially Verified Partially Verified Verified Verified Unverified Unverified Unverified Unverified Unverified Unverified Unverified Unverified | |
| 17-18-320-067-0000 17-18-320-030-0000 17-18-320-039-0000 16-10-403-017-0000 16-09-323-022-0000 16-09-313-004-0000 16-09-416-023-0000 16-10-100-036-0000 16-10-106-009-0000 16-10-106-010-0000 16-10-18-001-00000 16-10-18-001-00000 | 2128 W OGDEN AVE 2126 W OGDEN AVE 2134 W OGDEN AVE 4054 W CARROLL AVE 44 N LATROBE AVE 223 N LATROBE AVE 152 N LAPORTE AVE 4700 W SUPERIOR ST 4735 W ERIE ST 4733 W ERIE ST 173 N CICERO AVE | Owned by City V Owned by City Y Owned by City Y Owned by City Y Owned by City - | PD 30 PD 30 PD 30 RS-3 RS-3 RT-4 RS-3 M1-1 RS-3 RS-3 B3-2 | 28 WEST GARFIELD PARK 28 NEAR WEST SIDE 28 NEAR WEST SIDE 28 NEAR WEST SIDE 28 WEST GARRIELD PARK 28 AUSTIN | Unverified Partially Verified Partially Verified Partially Verified Verified Verified Unverified Unverified Unverified Unverified Unverified Unverified Unverified Unverified Unverified | 4/11/2003 |
| 17-18-320-067-0000 17-18-320-030-0000 17-18-320-039-0000 16-10-403-017-0000 16-09-323-022-0000 16-09-313-004-0000 16-10-100-036-0000 16-10-100-036-0000 16-10-106-010-0000 16-10-106-010-0000 16-10-106-010-0000 16-10-108-010-0000 16-10-38-001-0000 16-13-404-027-0000 | 2128 W OGDEN AVE 2126 W OGDEN AVE 2134 W OGDEN AVE 4054 W CARROLL AVE 44 N LATROBE AVE 223 N LATROBE AVE 152 N LAPORTE AVE 4700 W SUPERIOR ST 4655 W HURON ST 4735 W ERIE ST 179 N CICERO AVE 2738 W LEXINGTON ST | Owned by City Y Owned by City Y Owned by City Y Owned by City Y Owned by City - | PD 30 PD 30 PD 30 RS-3 RS-3 RT-4 RS-3 M1-1 RS-3 RS-3 RT-4 | 28 WEST GARFIELD PARK 28 NEAR WEST SIDE 28 NEAR WEST SIDE 28 NEAR WEST SIDE 28 WEST GARFIELD PARK 28 AUSTIN | Unverified Partially Verified Partially Verified Partially Verified Verified Verified Unverified Verified Verified | 4/11/2003 |
| 17-18-320-067-0000 17-18-320-030-0000 17-18-320-039-0000 16-10-403-017-0000 16-09-323-022-0000 16-09-313-004-0000 16-09-416-023-0000 16-10-100-036-0000 16-10-106-009-0000 16-10-106-010-0000 16-10-18-001-00000 16-10-18-001-00000 | 2128 W OGDEN AVE 2126 W OGDEN AVE 2134 W OGDEN AVE 4054 W CARROLL AVE 44 N LATROBE AVE 223 N LATROBE AVE 152 N LAPORTE AVE 4700 W SUPERIOR ST 4735 W ERIE ST 4733 W ERIE ST 173 N CICERO AVE | Owned by City V Owned by City Y Owned by City Y Owned by City Y Owned by City - | PD 30 PD 30 PD 30 RS-3 RS-3 RT-4 RS-3 M1-1 RS-3 RS-3 B3-2 | 28 WEST GARFIELD PARK 28 NEAR WEST SIDE 28 NEAR WEST SIDE 28 NEAR WEST SIDE 28 WEST GARRIELD PARK 28 AUSTIN | Unverified Partially Verified Partially Verified Partially Verified Verified Verified Unverified Unverified Unverified Unverified Unverified Unverified Unverified Unverified Unverified | 4/11/2003 |
| 17-18-320-067-0000 17-18-320-030-0000 17-18-320-039-0000 16-10-403-017-0000 16-09-323-022-0000 16-09-313-004-0000 16-10-100-036-0000 16-10-100-036-0000 16-10-106-010-0000 16-10-106-010-0000 16-10-106-010-0000 16-10-108-010-0000 16-10-38-001-0000 16-13-404-027-0000 | 2128 W OGDEN AVE 2126 W OGDEN AVE 2134 W OGDEN AVE 4054 W CARROLL AVE 44 N LATROBE AVE 223 N LATROBE AVE 152 N LAPORTE AVE 4700 W SUPERIOR ST 4655 W HURON ST 4735 W ERIE ST 179 N CICERO AVE 2738 W LEXINGTON ST | Owned by City Y Owned by City Y Owned by City Y Owned by City Y Owned by City - | PD 30 PD 30 PD 30 RS-3 RS-3 RT-4 RS-3 M1-1 RS-3 RS-3 RT-4 | 28 WEST GARFIELD PARK 28 NEAR WEST SIDE 28 NEAR WEST SIDE 28 NEAR WEST SIDE 28 WEST GARFIELD PARK 28 AUSTIN | Unverified Partially Verified Partially Verified Partially Verified Verified Verified Unverified Verified Verified | 4/11/2003 |
| 17-18-320-067-0000 17-18-320-030-0000 17-18-320-039-0000 16-10-403-017-0000 16-09-323-022-0000 16-09-313-004-0000 16-09-416-023-0000 16-10-100-036-0000 16-10-106-010-0000 16-10-118-001-00000 16-13-3404-027-0000 16-13-326-006-0000 | 2128 W OGDEN AVE 2126 W OGDEN AVE 2134 W OGDEN AVE 4054 W CARROLL AVE 44 N LATROBE AVE 223 N LATROBE AVE 152 N LAPORTE AVE 4700 W SUPERIOR ST 4755 W ERIE ST 4733 W ERIE ST 179 N CICERO AVE 2738 W LEXINGTON ST 3530 W ADAMS ST 1115 S ALBANY AVE | Owned by City V Owned by City Y Owned by City Y Owned by City Y Owned by City - | PD 30 PD 30 PD 30 PD 30 RS-3 RS-3 RT-4 RS-3 M1-1 RS-3 RS-3 RS-3 RS-3 RS-4 RS-3 | 28 WEST GARFIELD PARK 28 NEAR WEST SIDE 28 NEAR WEST SIDE 28 NEAR WEST SIDE 28 WEST GARFIELD PARK 28 AUSTIN | Unverified Partially Verified Partially Verified Partially Verified Verified Verified Unverified Unverified Unverified Unverified Unverified Unverified Unverified Unverified Verified Verified Verified Verified | 4/11/2003 |
| 17-18-320-067-0000 17-18-320-030-0000 17-18-320-039-0000 16-10-403-017-0000 16-09-323-022-0000 16-09-313-004-0000 16-10-100-036-0000 16-10-100-036-0000 16-10-106-010-0000 16-10-106-010-0000 16-11-106-010-0000 16-13-404-027-0000 16-13-404-027-0000 16-13-102-00000000000000000000000000000000 | 2128 W OGDEN AVE 2126 W OGDEN AVE 2134 W OGDEN AVE 4054 W CARROLL AVE 44 N LATROBE AVE 223 N LATROBE AVE 152 N LAPORTE AVE 4700 W SUPERIOR ST 4655 W HURON ST 4735 W ERIE ST 179 N CICERO AVE 2738 W LEXINGTON ST 3530 W ADAMS ST 1115 S ALBANY AVE 20 S SACRAMENTO BLVD | Owned by City Y Owned by City Y Owned by City Y Owned by City Y Owned by City - | PD 30 PD 30 PD 30 RS-3 RS-3 RS-3 RT-4 RS-3 M1-1 RS-3 RS-3 RS-3 RS-4 RT-4 RM-5 RT-4 | 28 WEST GARFIELD PARK 28 NEAR WEST SIDE 28 NEAR WEST SIDE 28 NEAR WEST SIDE 28 WEST GARFIELD PARK 28 AUSTIN 28 EAST GARFIELD PARK | Unverified Partially Verified Partially Verified Partially Verified Verified Verified Unverified Unverified Unverified Unverified Unverified Unverified Unverified Verified Verified Verified Verified Verified Verified Unverified Unverified | 4/11/2003 |
| 17-18-320-067-0000 17-18-320-030-0000 17-18-320-039-0000 16-10-403-017-0000 16-09-323-022-0000 16-09-313-004-0000 16-10-100-036-0000 16-10-100-036-0000 16-10-106-009-0000 16-10-106-009-0000 16-10-138-001-0000 16-13-318-001-0000 16-13-318-001-0000 16-13-33-00000 16-13-318-001-0000 16-13-318-001-0000 16-13-318-001-0000 16-13-318-001-0000 16-13-318-001-0000 16-13-318-001-0000 16-13-318-001-0000 16-13-318-001-0000 16-13-102-00000 16-13-102-0000000 | 2128 W OGDEN AVE 2126 W OGDEN AVE 2134 W OGDEN AVE 4054 W CARROLL AVE 44 N LATROBE AVE 223 N LATROBE AVE 152 N LAPORTE AVE 4700 W SUPERIOR ST 4655 W HURON ST 4733 W ERIE ST 179 N CICERO AVE 2738 W LEXINGTON ST 3330 W ADAMS ST 1115 S ALBANY AVE 20 S SACRAMENTO BLVD | Owned by City - Owned by City Y Owned by City Y Owned by City Y Owned by City - | PD 30 PD 30 PD 30 RS-3 RS-3 RS-3 RT-4 RS-3 M1-1 RS-3 RS-3 RS-3 RS-3 RS-4 RT-4 RM-5 RT-4 | 28 WEST GARFIELD PARK 28 NEAR WEST SIDE 28 NEAR WEST SIDE 28 NEAR WEST SIDE 28 WEST GARFIELD PARK 28 AUSTIN 28 EAST GARFIELD PARK | Unverified Partially Verified Partially Verified Partially Verified Verified Verified Unverified Verified Verified Verified Unverified Unverified Unverified Unverified Unverified | 4/11/2003 |
| 17-18-320-067-0000 17-18-320-030-0000 17-18-320-039-0000 16-10-403-017-0000 16-09-323-022-0000 16-09-313-004-0000 16-09-416-023-0000 16-10-100-036-0000 16-10-106-010-0000 16-10-118-001-0000 16-13-318-001-0000 16-13-3102-0000 16-13-3102-0000 16-13-3102-0000 16-13-3102-0000 16-13-102-0000 16-13-102-0000 16-13-102-0000 16-13-102-0000 16-13-102-0000 17-20-116-006-0000 | 2128 W OGDEN AVE 2126 W OGDEN AVE 2134 W OGDEN AVE 4054 W CARROLL AVE 44 N LATROBE AVE 223 N LATROBE AVE 152 N LAPORTE AVE 4700 W SUPERIOR ST 4755 W HURON ST 4735 W ERIE ST 173 N CICERO AVE 2738 W LEXINGTON ST 3530 W ADAMS ST 1115 S ALBANY AVE 20 S SACRAMENTO BLVD 30 S SACRAMENTO BLVD 1413 S ASHLAND AVE | Owned by City V Owned by City Y Owned by City Y Owned by City Y Owned by City - | PD 30 PD 30 PD 30 RS-3 RS-3 RT-4 RS-3 M1-1 RS-3 RS-2 RT-4 RM-5 RT-4 RM-5 RT-4 | 28 WEST GARFIELD PARK 28 NEAR WEST SIDE 28 NEAR WEST SIDE 28 NEAR WEST SIDE 28 WEST GARRIELD PARK 28 AUSTIN 28 EAST GARFIELD PARK 28 NORTH LAWNDALE 28 EAST GARFIELD PARK 28 AUST GARFIELD PARK 28 AUST GARFIELD PARK 28 NORTH LAWNDALE 28 EAST GARFIELD PARK 28 NORTH GARFIELD PARK | Unverified Partially Verified Partially Verified Partially Verified Verified Verified Unverified Unverified Unverified Unverified Unverified Unverified Unverified Verified Verified Verified Partially Verified Unverified Unverified Unverified Unverified Unverified Unverified Unverified | 4/11/2003 |
| 17-18-320-067-0000 17-18-320-030-0000 17-18-320-039-0000 16-10-403-017-0000 16-09-323-022-0000 16-09-313-004-0000 16-10-100-036-0000 16-10-100-036-0000 16-10-106-010-0000 16-10-106-010-0000 16-13-404-027-0000 16-13-404-027-0000 16-13-102-0000 16-13-102-00000 16-13-102-00000 16-13-102-00000 16-13-102-00000000000000000000000000000000 | 2128 W OGDEN AVE 2126 W OGDEN AVE 2134 W OGDEN AVE 4054 W CARROLL AVE 44 N LATROBE AVE 223 N LATROBE AVE 152 N LAPORTE AVE 4700 W SUPERIOR ST 4655 W HURON ST 4735 W ERIE ST 4733 W ERIE ST 179 N CICERO AVE 2738 W LEXINGTON ST 3530 W ADAMS ST 1115 A LIBANY AVE 20 S SACRAMENTO BLVD 1413 S ASHLAND AVE 3048 W ROOSEVELT RD | Owned by City - Owned by City Y Owned by City Y Owned by City Y Owned by City - | PD 30 PD 30 RS-3 RS-3 RS-3 RT-4 RS-3 RS-3 RS-3 RS-3 RS-4 RM-1 RS-3 RS-4 RT-4 RM-5 RT-4 RT-4 RT-4 PD 896 | 28 WEST GARFIELD PARK 28 NEAR WEST SIDE 28 NEAR WEST SIDE 28 NEAR WEST SIDE 28 WEST GARFIELD PARK 28 AUSTIN 28 EAST GARFIELD PARK 29 EAST GARFIELD PARK 20 EAST GARFIELD PARK 21 EAST GARFIELD PARK 22 EAST GARFIELD PARK 23 EAST GARFIELD PARK 24 EAST GARFIELD PARK 25 EAST GARFIELD PARK 26 EAST GARFIELD PARK 27 EAST GARFIELD PARK 28 EAST GARFIELD PARK 29 EAST GARFIELD PARK 20 EAST GARFIELD PARK 21 EAST GARFIELD PARK 22 EAST GARFIELD PARK 23 EAST GARFIELD PARK 24 EAST GARFIELD PARK 25 EAST GARFIELD PARK 26 EAST GARFIELD PARK 27 EAST GARFIELD PARK 28 EAST GARFIELD PARK 28 EAST GARFIELD PARK 29 EAST GARFIELD PARK 29 EAST GARFIELD PARK 20 EAST GARFIELD PARK 20 EAST GARFIELD PARK 21 EAST GARFIELD PARK 22 EAST GARFIELD PARK 23 EAST GARFIELD PARK 24 EAST GARFIELD PARK 26 EAST GARFIELD PARK 27 EAST GARFIELD PARK 28 EAST GARFIELD PARK 29 EAST GARFIELD PARK 20 EAST GARFIELD PARK 20 EAST GARFIELD PARK 21 EAST GARFIELD PARK 22 EAST GARFIELD PARK 23 EAST GARFIELD PARK 24 EAST GARFIELD PARK 26 EAST GARFIELD PARK 27 EAST GARFIELD PARK 28 EAST GARFIELD PARK 28 EAST GARFIELD PARK 29 EAST GARFIELD PARK 29 EAST GARFIELD PARK 20 EAST GARFIELD PARK 20 EAST GARFIELD PARK 21 EAST GARFIELD PARK | Unverified Partially Verified Partially Verified Partially Verified Verified Verified Unverified Verified Verified Verified Verified Unverified Unverified Unverified Unverified Unverified Unverified Unverified Unverified | 4/11/2003 |
| 17-18-320-067-0000 17-18-320-030-0000 17-18-320-039-0000 16-10-403-017-0000 16-09-323-022-0000 16-09-313-004-0000 16-09-416-023-0000 16-10-100-036-0000 16-10-106-010-0000 16-10-118-001-0000 16-13-318-001-0000 16-13-3102-0000 16-13-3102-0000 16-13-3102-0000 16-13-3102-0000 16-13-102-0000 16-13-102-0000 16-13-102-0000 16-13-102-0000 16-13-102-0000 17-20-116-006-0000 | 2128 W OGDEN AVE 2126 W OGDEN AVE 2134 W OGDEN AVE 4054 W CARROLL AVE 44 N LATROBE AVE 223 N LATROBE AVE 152 N LAPORTE AVE 4700 W SUPERIOR ST 4755 W HURON ST 4735 W ERIE ST 173 N CICERO AVE 2738 W LEXINGTON ST 3530 W ADAMS ST 1115 S ALBANY AVE 20 S SACRAMENTO BLVD 30 S SACRAMENTO BLVD 1413 S ASHLAND AVE | Owned by City V Owned by City Y Owned by City Y Owned by City Y Owned by City - | PD 30 PD 30 PD 30 RS-3 RS-3 RS-3 RT-4 RS-3 RS-3 B3-2 RT-4 RM-5 RT-4 RT-4 PD 896 CL-3 RT-4 | 28 WEST GARFIELD PARK 28 NEAR WEST SIDE 28 NEAR WEST SIDE 28 NEAR WEST SIDE 28 WEST GARRIELD PARK 28 AUSTIN 28 EAST GARFIELD PARK 28 NEAR WEST SIDE 28 NORTH LAWNDALE 28 NORTH LAWNDALE 28 EAST GARFIELD PARK | Unverified Partially Verified Partially Verified Partially Verified Verified Verified Unverified Verified Verified Unverified Unverified Unverified Unverified Unverified Unverified Unverified Unverified Unverified | 4/11/2003 |
| 17-18-320-067-0000 17-18-320-030-0000 17-18-320-039-0000 16-10-403-017-0000 16-09-323-022-0000 16-09-313-004-0000 16-10-100-036-0000 16-10-100-036-0000 16-10-106-010-0000 16-10-106-010-0000 16-13-404-027-0000 16-13-404-027-0000 16-13-102-0000 16-13-102-00000 16-13-102-00000 16-13-102-00000 16-13-102-00000000000000000000000000000000 | 2128 W OGDEN AVE 2126 W OGDEN AVE 2134 W OGDEN AVE 4054 W CARROLL AVE 44 N LATROBE AVE 223 N LATROBE AVE 152 N LAPORTE AVE 4700 W SUPERIOR ST 4655 W HURON ST 4735 W ERIE ST 4733 W ERIE ST 179 N CICERO AVE 2738 W LEXINGTON ST 3530 W ADAMS ST 1115 A LIBANY AVE 20 S SACRAMENTO BLVD 1413 S ASHLAND AVE 3048 W ROOSEVELT RD | Owned by City - Owned by City Y Owned by City Y Owned by City Y Owned by City - | PD 30 PD 30 RS-3 RS-3 RS-3 RT-4 RS-3 RS-3 RS-3 RS-3 RS-4 RM-1 RS-3 RS-4 RT-4 RM-5 RT-4 RT-4 RT-4 PD 896 | 28 WEST GARFIELD PARK 28 NEAR WEST SIDE 28 NEAR WEST SIDE 28 NEAR WEST SIDE 28 WEST GARFIELD PARK 28 AUSTIN 28 EAST GARFIELD PARK 29 EAST GARFIELD PARK 20 EAST GARFIELD PARK 21 EAST GARFIELD PARK 22 EAST GARFIELD PARK 23 EAST GARFIELD PARK 24 EAST GARFIELD PARK 25 EAST GARFIELD PARK 26 EAST GARFIELD PARK 27 EAST GARFIELD PARK 28 EAST GARFIELD PARK 29 EAST GARFIELD PARK 20 EAST GARFIELD PARK 21 EAST GARFIELD PARK 22 EAST GARFIELD PARK 23 EAST GARFIELD PARK 24 EAST GARFIELD PARK 25 EAST GARFIELD PARK 26 EAST GARFIELD PARK 27 EAST GARFIELD PARK 28 EAST GARFIELD PARK 28 EAST GARFIELD PARK 29 EAST GARFIELD PARK 29 EAST GARFIELD PARK 20 EAST GARFIELD PARK 20 EAST GARFIELD PARK 21 EAST GARFIELD PARK 22 EAST GARFIELD PARK 23 EAST GARFIELD PARK 24 EAST GARFIELD PARK 26 EAST GARFIELD PARK 27 EAST GARFIELD PARK 28 EAST GARFIELD PARK 29 EAST GARFIELD PARK 20 EAST GARFIELD PARK 20 EAST GARFIELD PARK 21 EAST GARFIELD PARK 22 EAST GARFIELD PARK 23 EAST GARFIELD PARK 24 EAST GARFIELD PARK 26 EAST GARFIELD PARK 27 EAST GARFIELD PARK 28 EAST GARFIELD PARK 28 EAST GARFIELD PARK 29 EAST GARFIELD PARK 29 EAST GARFIELD PARK 20 EAST GARFIELD PARK 20 EAST GARFIELD PARK 21 EAST GARFIELD PARK | Unverified Partially Verified Partially Verified Partially Verified Verified Verified Unverified Verified Verified Verified Verified Unverified Unverified Unverified Unverified Unverified Unverified Unverified Unverified | 4/11/2003 |
| 17-18-320-067-0000 17-18-320-030-0000 17-18-320-039-0000 16-10-403-017-0000 16-09-323-022-0000 16-09-313-004-0000 16-09-313-004-0000 16-10-106-003-0000 16-10-106-009-0000 16-10-318-001-0000 16-13-3404-027-0000 16-13-326-006-0000 16-13-326-006-0000 16-13-326-006-0000 16-13-326-038-0000 17-20-116-006-0000 16-13-326-038-0000 16-13-326-038-0000 16-13-10-021-00000 16-13-10-012-00000 16-13-10-012-00000 16-13-10-012-00000000000000000000000000000 | 2128 W OGDEN AVE 2126 W OGDEN AVE 2134 W OGDEN AVE 4054 W CARROLL AVE 44 N LATROBE AVE 223 N LATROBE AVE 152 N LAPORTE AVE 4700 W SUPPRIOR ST 4655 W HURON ST 4733 W ERIE ST 4733 W ERIE ST 179 N CICERO AVE 2738 W LEXINGTON ST 3530 W ADAMS ST 1115 S ALBANY AVE 20 S SACRAMENTO BLVD 1413 S ASHLAND AVE 3048 W ROOSEVELT RD 43 S ALBANY AVE | Owned by City V Owned by City Y Owned by City Y Owned by City Y Owned by City - | PD 30 PD 30 PD 30 RS-3 RS-3 RS-3 RT-4 RS-3 RS-3 B3-2 RT-4 RM-5 RT-4 RT-4 PD 896 CL-3 RT-4 | 28 WEST GARFIELD PARK 28 NEAR WEST SIDE 28 NEAR WEST SIDE 28 NEAR WEST SIDE 28 WEST GARRIELD PARK 28 AUSTIN 28 EAST GARFIELD PARK 28 NEAR WEST SIDE 28 NORTH LAWNDALE 28 NORTH LAWNDALE 28 EAST GARFIELD PARK | Unverified Partially Verified Partially Verified Partially Verified Verified Verified Unverified Verified Verified Unverified Unverified Unverified Unverified Unverified Unverified Unverified Unverified Unverified | 4/11/2003 |
| 17-18-320-067-0000 17-18-320-030-0000 17-18-320-039-0000 16-10-403-017-0000 16-09-323-022-0000 16-09-313-004-0000 16-09-313-004-0000 16-10-100-036-00000 16-10-100-0010-00000 16-10-106-010-00000 16-10-106-010-00000 16-13-404-027-00000 16-13-102-0010-000000000000000000000000000 | 2128 W OGDEN AVE 2126 W OGDEN AVE 2134 W OGDEN AVE 4054 W CARROLL AVE 44 N LATROBE AVE 223 N LATROBE AVE 152 N LAPORTE AVE 4700 W SUPERIOR ST 4655 W HURON ST 4735 W ERIE ST 4733 W ERIE ST 179 N CICERO AVE 2738 W LEXINGTON ST 3530 W ADAMS ST 1115 A LIBANY AVE 20 S SACRAMENTO BLVD 1413 S ASHLAND AVE 3048 W ROOSEVELT RD 43 S ALBANY AVE 1128 S SACRAMENTO BLVD 1128 S SACRAMENTO BLVD | Owned by City - Owned by City Y Owned by City Y Owned by City Y Owned by City - | PD 30 PD 30 RS-3 RS-3 RS-3 RT-4 RS-3 RS-3 RT-4 RS-3 RT-4 RM-5 RT-4 RT-4 RT-4 RT-4 RT-4 RT-4 RT-4 RT-4 | 28 WEST GARFIELD PARK 28 NEAR WEST SIDE 28 NEAR WEST SIDE 28 NEAR WEST SIDE 28 WEST GARFIELD PARK 28 AUSTIN 28 EAST GARFIELD PARK 29 EAST GARFIELD PARK 29 EAST GARFIELD PARK 20 EAST GARFIELD PARK 20 EAST GARFIELD PARK 21 EAST GARFIELD PARK 22 NORTH LAWNDALE 23 NORTH LAWNDALE 24 NORTH LAWNDALE 25 NORTH LAWNDALE 26 NORTH LAWNDALE 27 NORTH LAWNDALE 28 NORTH LAWNDALE 28 NORTH LAWNDALE | Unverified Partially Verified Partially Verified Partially Verified Verified Verified Unverified Verified Verified Verified Verified Unverified | 4/11/2003 |
| 17-18-320-067-0000 17-18-320-030-0000 17-18-320-039-0000 16-10-403-017-0000 16-09-323-022-0000 16-09-313-004-0000 16-09-416-023-0000 16-10-100-0000 16-10-105-001-0000 16-10-106-009-0000 16-10-318-001-0000 16-13-3404-027-0000 16-13-326-006-0000 16-13-326-006-0000 16-13-326-038-0000 17-20-116-006-0000 16-13-326-038-0000 16-13-326-038-0000 16-13-327-028-0000 16-13-327-028-0000 16-13-328-029-0000 16-13-328-029-0000 16-13-328-029-0000 16-13-328-029-0000 | 2128 W OGDEN AVE 2126 W OGDEN AVE 2134 W OGDEN AVE 4054 W CARROLL AVE 44 N LATROBE AVE 223 N LATROBE AVE 152 N LAPORTE AVE 152 N LAPORTE AVE 4700 W SUPERIOR ST 4755 W HURON ST 4733 W ERIE ST 179 N CICERO AVE 2738 W LEXINGTON ST 3530 W ADAMS ST 1115 S ALBANY AVE 20 S SACRAMENTO BLVD 1413 S ASHLAND AVE 3048 W ROOSEVELT RD 43 S ALBANY AVE 1128 S SACRAMENTO BLVD 1140 S RICHMOND ST | Owned by City Y Owned by City - | PD 30 PD 30 PD 30 RS-3 RS-3 RT-4 RS-3 RT-4 RS-3 B3-2 RT-4 RM-5 RT-4 PD 896 C1-3 RT-4 RT-4 RT-4 RT-4 RT-4 RT-4 RT-4 | 28 WEST GARFIELD PARK 28 NEAR WEST SIDE 28 NEAR WEST SIDE 28 NEAR WEST SIDE 28 WEST GARRIELD PARK 28 AUSTIN 28 EAST GARFIELD PARK 28 NORTH LAWNDALE 28 EAST GARFIELD PARK 28 NORTH LAWNDALE 28 RORTH LAWNDALE 28 EAST GARFIELD PARK 28 NORTH LAWNDALE 28 RORTH LAWNDALE 28 NORTH LAWNDALE | Unverified Partially Verified Partially Verified Partially Verified Verified Verified Unverified | 4/11/2003 |
| 17-18-320-067-0000 17-18-320-030-0000 17-18-320-039-0000 16-10-403-017-0000 16-09-323-022-0000 16-09-313-004-0000 16-09-313-004-0000 16-10-100-036-0000 16-10-106-010-0000 16-10-106-010-0000 16-13-3404-027-0000 16-13-3102-032-0000 16-13-102-032-0000 16-13-326-006-0000 16-13-326-006-0000 16-13-326-006-0000 16-13-326-006-0000 16-13-327-028-0000 16-13-328-038-0000 16-13-328-038-0000 16-13-328-038-0000 16-13-328-038-0000 16-13-328-038-0000 16-13-328-038-0000 16-13-102-00000 16-13-328-038-0000 16-13-328-038-0000 16-13-328-038-0000 16-13-328-038-0000 16-13-328-038-0000 16-13-328-038-0000 16-13-328-038-0000 16-13-328-038-0000 16-13-328-038-0000 16-13-328-038-0000 16-13-328-038-0000 16-13-328-038-00000 16-13-328-038-0000 16-13-328-038-0000 16-13-328-038-0000 | 2128 W OGDEN AVE 2126 W OGDEN AVE 2134 W OGDEN AVE 4054 W CARROLL AVE 44 N LATROBE AVE 223 N LATROBE AVE 152 N LAPORTE AVE 152 N LAPORTE AVE 4700 W SUPERIOR ST 4655 W HURON ST 4735 W ERIE ST 4733 W ERIE ST 1739 N CICERO AVE 2738 W LEXINGTON ST 3530 W ADAMS ST 1115 S ALBANY AVE 20 S SACRAMENTO BLVD 1413 S ASHLAND AVE 3048 W ROOSEVELT RD 43 S ALBANY AVE 1128 S SACRAMENTO BLVD 1140 S RICHMOND ST 4359 W MONROE ST 4318 W WILCOX ST | Owned by City V Owned by City Y Owned by City Y Owned by City Y Owned by City - | PD 30 PD 30 RS-3 RS-3 RS-3 RT-4 RS-3 RT-4 RS-3 RT-4 RT-4 RT-4 RT-4 RT-4 RT-4 RT-4 RT-4 | 28 WEST GARFIELD PARK 28 NEAR WEST SIDE 28 NEAR WEST SIDE 28 NEAR WEST SIDE 28 WEST GARRIELD PARK 28 AUSTIN 28 EAST GARFIELD PARK 28 NORTH LAWNDALE 28 EAST GARFIELD PARK 28 NORTH LAWNDALE 28 WEST GARFIELD PARK | Unverified Partially Verified Partially Verified Partially Verified Verified Verified Unverified | 4/11/2003 |
| 17-18-320-067-0000 17-18-320-030-0000 17-18-320-039-0000 16-10-403-017-0000 16-09-323-022-0000 16-09-313-004-0000 16-10-100-036-0000 16-10-100-036-0000 16-10-100-0000 16-10-106-010-0000 16-11-106-010-0000 16-13-404-027-0000 16-13-404-027-0000 16-13-102-007-0000 16-13-102-007-0000 16-13-102-007-0000 16-13-102-007-0000 16-13-102-007-0000 16-13-102-007-0000 16-13-203-00000 16-13-203-00000 16-13-203-00000 16-13-204-003-00000 16-13-205-0000000000000000000000000000000000 | 2128 W OGDEN AVE 2126 W OGDEN AVE 2134 W OGDEN AVE 4054 W CARROLL AVE 44 N LATROBE AVE 223 N LATROBE AVE 152 N LAPORTE AVE 4700 W SUPERIOR ST 4655 W HURON ST 4735 W ERIE ST 4733 W ERIE ST 179 N CICERO AVE 2738 W LEXINGTON ST 3530 W ADAMS ST 1115 S ALBANY AVE 20 S SACRAMENTO BLVD 1413 S ASHLAND AVE 3048 W ROOSEVELT RD 43 S ALBANY AVE 1128 S SACRAMENTO BLVD 1140 S RICHMOND ST 4359 W MONROE ST 4318 W WILCOX ST 4110 W WILCOX ST | Owned by City Y Owned by City - | PD 30 PD 30 RS-3 RS-3 RS-3 RT-4 RS-3 RS-3 RT-4 RS-3 RT-4 RM-5 RT-4 RT-4 RT-4 RT-4 RT-4 RT-4 RT-4 RT-4 | 28 WEST GARFIELD PARK 28 NEAR WEST SIDE 28 NEAR WEST SIDE 28 NEAR WEST SIDE 28 WEST GARFIELD PARK 28 AUSTIN 28 EAST GARFIELD PARK 28 EAST GARFIELD PARK 28 NORTH LAWNDALE 28 WEST GARFIELD PARK 28 WEST GARFIELD PARK 28 WEST GARFIELD PARK 28 WEST GARFIELD PARK | Unverified Partially Verified Partially Verified Partially Verified Verified Verified Unverified Verified Verified Verified Verified Unverified | 4/11/2003 |
| 17-18-320-067-0000 17-18-320-030-0000 17-18-320-039-0000 16-10-403-017-0000 16-09-323-022-0000 16-09-313-004-0000 16-09-416-023-0000 16-10-100-036-0000 16-10-100-036-0000 16-10-106-009-0000 16-10-318-001-0000 16-13-3404-027-0000 16-13-3404-027-0000 16-13-326-006-0000 16-13-326-003-0000 16-13-326-038-0000 16-13-326-038-0000 16-13-320-0000 16-13-320-0000 16-13-320-0000 16-13-320-0000 16-13-320-0000 16-13-320-0000 16-13-320-0000 16-13-320-0000 16-13-320-0000 16-13-320-0000 16-13-320-0000 16-13-320-0000 16-13-320-0000 16-15-204-001-0000 16-15-204-001-0000 16-15-204-001-0000 16-15-204-001-0000 16-15-204-001-0000 16-15-204-001-0000 16-15-204-001-0000 16-15-204-001-0000 | 2128 W OGDEN AVE 2126 W OGDEN AVE 2134 W OGDEN AVE 4054 W CARROLL AVE 44 N LATROBE AVE 223 N LATROBE AVE 152 N LAPORTE AVE 152 N LAPORTE AVE 4700 W SUPERIOR ST 4755 W HURON ST 4733 W ERIE ST 179 N CICERO AVE 2738 W LEXINGTON ST 3530 W ADAMS ST 1115 S ALBANY AVE 20 S SACRAMENTO BLVD 1413 S ASHLAND AVE 3048 W ROOSEVELT RD 43 S ALBANY AVE 1128 S SACRAMENTO BLVD 1140 S RICHMOND ST 4359 W MONROE ST 4318 W WILCOX ST 4110 W WILCOX ST 4104 W ADAMS ST | Owned by City Y Owned by City - | PD 30 PD 30 RS-3 RS-3 RS-3 RT-4 RS-3 RT-4 RS-3 RS-3 RT-4 RS-3 RT-4 RT-4 RT-4 RT-4 RT-4 RT-4 RT-4 RT-4 | 28 WEST GARFIELD PARK 28 NEAR WEST SIDE 28 NEAR WEST SIDE 28 NEAR WEST SIDE 28 WEST GARRIELD PARK 28 AUSTIN 28 EAST GARFIELD PARK 28 EAST GARFIELD PARK 28 EAST GARFIELD PARK 28 NORTH LAWNDALE 28 EAST GARFIELD PARK 28 NORTH LAWNDALE 28 EAST GARFIELD PARK 28 NORTH LAWNDALE 28 NORTH LAWNDALE 28 NORTH LAWNDALE 28 WEST GARFIELD PARK | Unverified Partially Verified Partially Verified Partially Verified Verified Verified Unverified | 4/11/2003 |
| 17-18-320-067-0000 17-18-320-030-0000 17-18-320-039-0000 16-10-403-017-0000 16-09-323-022-0000 16-09-313-004-0000 16-10-100-036-0000 16-10-100-036-0000 16-10-100-0000 16-10-106-010-0000 16-11-106-010-0000 16-13-404-027-0000 16-13-404-027-0000 16-13-102-007-0000 16-13-102-007-0000 16-13-102-007-0000 16-13-102-007-0000 16-13-102-007-0000 16-13-102-007-0000 16-13-203-00000 16-13-203-00000 16-13-203-00000 16-13-204-003-00000 16-13-205-0000000000000000000000000000000000 | 2128 W OGDEN AVE 2126 W OGDEN AVE 2134 W OGDEN AVE 4054 W CARROLL AVE 44 N LATROBE AVE 223 N LATROBE AVE 152 N LAPORTE AVE 4700 W SUPERIOR ST 4655 W HURON ST 4735 W ERIE ST 4733 W ERIE ST 179 N CICERO AVE 2738 W LEXINGTON ST 3530 W ADAMS ST 1115 S ALBANY AVE 20 S SACRAMENTO BLVD 1413 S ASHLAND AVE 3048 W ROOSEVELT RD 43 S ALBANY AVE 1128 S SACRAMENTO BLVD 1140 S RICHMOND ST 4359 W MONROE ST 4318 W WILCOX ST 4110 W WILCOX ST | Owned by City Y Owned by City - | PD 30 PD 30 RS-3 RS-3 RS-3 RT-4 RS-3 RS-3 RT-4 RS-3 RT-4 RM-5 RT-4 RT-4 RT-4 RT-4 RT-4 RT-4 RT-4 RT-4 | 28 WEST GARFIELD PARK 28 NEAR WEST SIDE 28 NEAR WEST SIDE 28 NEAR WEST SIDE 28 WEST GARFIELD PARK 28 AUSTIN 28 EAST GARFIELD PARK 28 EAST GARFIELD PARK 28 NORTH LAWNDALE 28 WEST GARFIELD PARK 28 WEST GARFIELD PARK 28 WEST GARFIELD PARK 28 WEST GARFIELD PARK | Unverified Partially Verified Partially Verified Partially Verified Verified Verified Unverified Verified Verified Verified Verified Unverified | 4/11/2003 |
| 17-18-320-067-0000 17-18-320-030-0000 17-18-320-039-0000 16-10-403-017-0000 16-09-323-022-0000 16-09-313-004-0000 16-09-416-023-0000 16-10-100-036-0000 16-10-100-036-0000 16-10-106-009-0000 16-10-318-001-0000 16-13-3404-027-0000 16-13-3404-027-0000 16-13-326-006-0000 16-13-326-003-0000 16-13-326-038-0000 16-13-326-038-0000 16-13-320-0000 16-13-320-0000 16-13-320-0000 16-13-320-0000 16-13-320-0000 16-13-320-0000 16-13-320-0000 16-13-320-0000 16-13-320-0000 16-13-320-0000 16-13-320-0000 16-13-320-0000 16-13-320-0000 16-15-204-001-0000 16-15-204-001-0000 16-15-204-001-0000 16-15-204-001-0000 16-15-204-001-0000 16-15-204-001-0000 16-15-204-001-0000 16-15-204-001-0000 | 2128 W OGDEN AVE 2126 W OGDEN AVE 2134 W OGDEN AVE 4054 W CARROLL AVE 44 N LATROBE AVE 223 N LATROBE AVE 152 N LAPORTE AVE 152 N LAPORTE AVE 4700 W SUPERIOR ST 4755 W HURON ST 4733 W ERIE ST 179 N CICERO AVE 2738 W LEXINGTON ST 3530 W ADAMS ST 1115 S ALBANY AVE 20 S SACRAMENTO BLVD 1413 S ASHLAND AVE 3048 W ROOSEVELT RD 43 S ALBANY AVE 1128 S SACRAMENTO BLVD 1140 S RICHMOND ST 4359 W MONROE ST 4318 W WILCOX ST 4110 W WILCOX ST 4104 W ADAMS ST | Owned by City Y Owned by City - | PD 30 PD 30 RS-3 RS-3 RS-3 RT-4 RS-3 RT-4 RS-3 RS-3 RT-4 RS-3 RT-4 RT-4 RT-4 RT-4 RT-4 RT-4 RT-4 RT-4 | 28 WEST GARFIELD PARK 28 NEAR WEST SIDE 28 NEAR WEST SIDE 28 NEAR WEST SIDE 28 WEST GARRIELD PARK 28 AUSTIN 28 EAST GARFIELD PARK 28 EAST GARFIELD PARK 28 EAST GARFIELD PARK 28 NORTH LAWNDALE 28 EAST GARFIELD PARK 28 NORTH LAWNDALE 28 EAST GARFIELD PARK 28 NORTH LAWNDALE 28 NORTH LAWNDALE 28 NORTH LAWNDALE 28 WEST GARFIELD PARK | Unverified Partially Verified Partially Verified Partially Verified Verified Verified Unverified | 4/11/2003 |
| 17-18-320-067-0000 17-18-320-030-0000 17-18-320-030-0000 16-10-403-017-0000 16-09-323-022-0000 16-09-313-004-0000 16-10-100-036-0000 16-10-100-036-0000 16-10-100-0000 16-10-106-010-0000 16-11-106-010-0000 16-13-404-027-0000 16-13-404-027-0000 16-13-102-007-0000 16-13-102-007-0000 16-13-102-007-0000 16-13-102-007-0000 16-13-102-007-0000 16-13-102-007-0000 16-13-208-0000 16-13-208-0000 16-13-208-0000 16-13-208-0000 16-13-208-0000 16-13-208-0000 16-13-208-0000 16-13-208-0000 16-13-208-0000 16-15-208-0010000 16-15-208-0010000 16-15-208-0010000 16-15-208-0010000 16-15-208-0010000 16-15-208-0010000 16-15-208-0010000 16-15-208-0010000 16-15-208-0010000 16-15-208-0010000 | 2128 W OGDEN AVE 2126 W OGDEN AVE 2134 W OGDEN AVE 4054 W CARROLL AVE 44 N LATROBE AVE 223 N LATROBE AVE 152 N LAPORTE AVE 4700 W SUPERIOR ST 4655 W HURON ST 4735 W ERIE ST 179 N CICERO AVE 2738 W LEXINGTON ST 3530 W ADAMS ST 1115 S ALBANY AVE 20 S SACRAMENTO BLVD 1413 S ASHLAND AVE 3048 W ROOSEVELT RD 43 S ALBANY AVE 1128 S SACRAMENTO BLVD 1140 S RICHMOND ST 4359 W MONROE ST 4318 W WILCOX ST 4048 W ADAMS ST 4110 W WILCOX ST 4048 W ADAMS ST 4218 W JACKSON BLVD 2850 W FLOURNOY ST | Owned by City Y Owned by City - | PD 30 PD 30 RS-3 RS-3 RT-4 RS-3 RT-4 RS-3 RT-4 RT-4 RT-4 RT-4 RT-4 RT-4 RT-4 RT-4 | 28 WEST GARFIELD PARK 28 NEAR WEST SIDE 28 NEAR WEST SIDE 28 NEAR WEST SIDE 28 WEST GARRIELD PARK 28 AUSTIN 28 EAST GARFIELD PARK 28 NORTH LAWNDALE 28 EAST GARFIELD PARK 28 NORTH LAWNDALE 28 NORTH LAWNDALE 28 NORTH LAWNDALE 28 NORTH LAWNDALE 28 WEST GARFIELD PARK | Unverified Partially Verified Partially Verified Partially Verified Verified Verified Unverified | 4/11/2003 |
| 17-18-320-067-0000 17-18-320-030-0000 17-18-320-039-0000 16-10-403-017-0000 16-09-323-022-0000 16-09-313-004-0000 16-09-416-023-0000 16-10-100-036-0000 16-10-100-036-0000 16-10-106-009-0000 16-13-18-001-0000 16-13-18-001-0000 16-13-18-001-0000 16-13-18-001-0000 16-13-102-007-0000 16-13-326-008-0000 16-13-326-008-0000 16-13-326-008-0000 16-13-326-008-0000 16-13-327-008-0000 16-13-328-029-0000 16-13-328-029-0000 16-15-204-001-0000 16-15-204-001-0000 16-15-204-001-0000 16-15-204-001-0000 16-15-204-001-0000 16-15-208-0000 16-15-208-0000 16-15-208-0000 16-15-208-0000 16-15-208-0000 16-15-208-0000 16-15-208-0000 16-15-213-027-0000 16-15-213-027-0000 16-15-213-027-0000 16-15-313-039-0000 | 2128 W OGDEN AVE 2126 W OGDEN AVE 2134 W OGDEN AVE 4054 W CARROLL AVE 44 N LATROBE AVE 223 N LATROBE AVE 152 N LAPORTE AVE 152 N LAPORTE AVE 4700 W SUPERIOR ST 4755 W ERIE ST 4733 W ERIE ST 179 N CICERO AVE 2738 W LEXINGTON ST 3530 W ADAMS ST 1115 S ALBANY AVE 20 S SACRAMENTO BLVD 30 S SACRAMENTO BLVD 1413 S ASHLAND AVE 3048 W ROOSEVELT RD 4359 W MONROE ST 4318 W WILCOX ST 4110 W WILCOX ST 4110 W WILCOX ST 4104 W ADAMS ST 4218 W JACKSON BLVD 850 W FLOURNOY ST 2810 W ADAMS ST 4218 W JACKSON BLVD 850 W FLOURNOY ST 2810 W ADAMS ST 4218 W JACKSON BLVD 850 W FLOURNOY ST 2810 W ROOSEVELT RD | Owned by City Y Owned by City - | PD 30 PD 30 RS-3 RS-3 RS-3 RT-4 RS-3 RT-4 RS-3 RS-3 RT-4 RM-5 RT-4 RT-4 RT-4 RT-4 RT-4 RT-4 RT-4 RT-4 | 28 WEST GARFIELD PARK 28 NEAR WEST SIDE 28 NEAR WEST SIDE 28 NEAR WEST SIDE 28 WEST GARRIELD PARK 28 AUSTIN 28 EAST GARFIELD PARK 28 NORTH LAWNDALE 28 EAST GARFIELD PARK 28 NORTH LAWNDALE 28 NORTH LAWNDALE 28 WEST GARRIELD PARK 28 AUST GARRIELD PAR | Unverified Partially Verified Partially Verified Partially Verified Verified Verified Unverified | 4/11/2003 |
| 17-18-320-067-0000 17-18-320-030-0000 17-18-320-030-0000 15-10-403-017-0000 16-09-323-022-0000 16-09-313-004-0000 16-10-100-036-0000 16-10-100-036-0000 16-10-106-010-0000 16-10-106-010-0000 16-13-3404-027-0000 16-13-3102-032-0000 16-13-3102-032-0000 17-20-116-006-0000 16-13-326-006-0000 16-13-326-006-0000 16-13-326-006-0000 16-13-327-028-0000 16-13-328-009-0000 16-13-328-009-0000 16-15-204-001-0000 16-15-204-001-0000 16-15-204-001-0000 16-15-204-001-0000 16-15-210-028-0000 16-15-210-028-0000 16-15-210-028-0000 16-15-210-028-0000 16-15-210-028-0000 16-15-211-028-0000 16-15-211-028-0000 16-15-303-025-0000 16-13-303-025-0000 16-13-303-025-00000 16-13-303-025-00000 16-13-31-303-00000 16-14-111-028-0000 | 2128 W OGDEN AVE 2126 W OGDEN AVE 2134 W OGDEN AVE 4054 W CARROLL AVE 44 N LATROBE AVE 223 N LATROBE AVE 122 N LAPORTE AVE 152 N LAPORTE AVE 4700 W SUPERIOR ST 4655 W HURON ST 4735 W ERIE ST 4733 W ERIE ST 179 N CICERO AVE 2738 W LEXINGTON ST 3530 W ADAMS ST 1115 S ALBANY AVE 20 S SACRAMENTO BLVD 1413 S ASHLAND AVE 3048 W ROOSEVELT RD 435 AUR AND AVE 1128 S SACRAMENTO BLVD 1140 S RICHMOND ST 4359 W MONROE ST 4318 W WILCOX ST 4018 W JACKSON BLVD 2850 W FLOURNOY ST 2810 W FLOURNOY ST 2810 W FLOURNOY ST 2810 W ROOSEVELT RD | Owned by City - Owned by City Y Owned by City Y Owned by City Y Owned by City - | PD 30 PD 30 RS-3 RS-3 RS-3 RT-4 RS-3 RT-4 RS-3 RT-4 RT-4 RT-4 RT-4 RT-4 RT-4 RT-4 RT-4 | 28 WEST GARFIELD PARK 28 NEAR WEST SIDE 28 NEAR WEST SIDE 28 NEAR WEST SIDE 28 NEAR WEST SIDE 28 WEST GARRIELD PARK 28 AUSTIN 28 EAST GARFIELD PARK 28 NORTH LAWNDALE 28 EAST GARFIELD PARK 28 NORTH LAWNDALE 28 NORTH LAWNDALE 28 WEST GARFIELD PARK 28 EAST GARFIELD PARK 28 AUST GARFIELD PARK 29 AUST GARFIELD PARK 20 AUST GARFIE | Unverified Partially Verified Partially Verified Partially Verified Verified Verified Unverified | 4/11/2003 |
| 17-18-320-067-0000 17-18-320-030-0000 17-18-320-030-0000 16-10-403-017-0000 16-09-323-022-0000 16-09-313-004-0000 16-09-313-004-0000 16-10-100-036-00000 16-10-100-036-00000 16-10-106-0010-00000 16-10-106-010-00000 16-13-102-00000000000000000000000000000000 | 2128 W OGDEN AVE 2126 W OGDEN AVE 2134 W OGDEN AVE 4054 W CARROLL AVE 44 N LATROBE AVE 122 N LATROBE AVE 123 N LATROBE AVE 125 N LAPORTE AVE 4700 W SUPERIOR ST 4655 W HURON ST 4733 W ERIE ST 179 N CICERO AVE 2738 W LEXINGTON ST 3330 W ADAMS ST 1115 S ALBANY AVE 20 S SACRAMENTO BLVD 1413 S ASHLAND AVE 1048 W ROOSEVELT RD 43 S ALBANY AVE 1128 S SACRAMENTO BLVD 1413 S SACRAMENTO BLVD 1414 S RICHMOND ST 4359 W MONROE ST 4318 W WILCOX ST 4048 W ADAMS ST 410 W WILCOX ST 4048 W ADAMS ST 4218 W IACKSON BLVD 2850 W FLOURNOY ST 2810 W ROOSEVELT RD 343 S ABAMLIN BLVD 2850 W FLOURNOY ST 2810 W ROOSEVELT RD 343 S ABAMLIN BLVD 3108 W JACKSON BLVD | Owned by City Y Owned by City - | PD 30 PD 30 PD 30 RS-3 RS-3 RS-3 RT-4 RS-3 RS-3 RT-4 RS-3 RS-3 RT-4 RT-4 RT-4 RT-4 RT-4 RT-4 RT-4 RT-4 | 28 WEST GARFIELD PARK 28 NEAR WEST SIDE 28 NEAR WEST SIDE 28 NEAR WEST SIDE 28 WEST GARFIELD PARK 28 AUSTIN 28 EAST GARFIELD PARK 28 EAST GARFIELD PARK 28 EAST GARFIELD PARK 28 MEAR WEST SIDE 28 NORTH LAWNDALE 28 NORTH LAWNDALE 28 WEST GARFIELD PARK 28 NORTH LAWNDALE 28 WEST GARFIELD PARK 28 NORTH LAWNDALE 38 WEST GARFIELD PARK 38 NORTH LAWNDALE 38 NOR | Unverified Partially Verified Partially Verified Partially Verified Verified Verified Unverified Verified Verified Verified Verified Unverified | 4/11/2003 |
| 17-18-320-067-0000 17-18-320-030-0000 17-18-320-039-0000 16-10-403-017-0000 16-09-323-022-0000 16-09-313-004-0000 16-09-416-023-0000 16-10-100-036-0000 16-10-100-036-0000 16-10-106-009-0000 16-10-318-001-0000 16-13-3404-027-0000 16-13-3404-027-0000 16-13-326-005-0000 16-13-326-005-0000 16-13-326-005-0000 16-13-326-005-0000 16-13-326-005-0000 16-13-326-005-0000 16-13-326-005-0000 16-13-327-028-0000 16-13-328-029-0000 16-15-204-01-0000 16-15-213-027-0000 16-15-205-0000 16-15-205-0000 16-15-205-0000 16-15-213-027-0000 16-15-213-027-0000 16-15-213-027-0000 16-15-213-027-0000 16-15-213-027-0000 16-13-313-039-0000 16-13-313-039-0000 16-13-313-039-0000 16-13-313-039-0000 16-13-313-039-0000 16-13-313-039-0000 16-13-313-039-0000 16-13-311-038-0000 16-13-114-038-0000 | 2128 W OGDEN AVE 2126 W OGDEN AVE 2134 W OGDEN AVE 4054 W CARROLL AVE 44 N LATROBE AVE 223 N LATROBE AVE 152 N LAPORTE AVE 152 N LAPORTE AVE 4700 W SUPERIOR ST 4755 W ERIE ST 4733 W ERIE ST 179 N CICERO AVE 2738 W LEXINGTON ST 3530 W ADAMS ST 1115 S ALBANY AVE 20 S SACRAMENTO BLVD 30 S SACRAMENTO BLVD 1413 S ASHLAND AVE 3048 W ROOSEVELT RD 435 W WILCOX ST 4110 W WILCOX ST 4110 W WILCOX ST 4110 W WILCOX ST 4128 W JACKSON BLVD 2850 W FLOURNOY ST 2810 W FROOSEVELT RD 334 S HAMILIN BLVD 3108 W JACKSON BLVD 3108 W JACKSON BLVD 3108 W JACKSON BLVD 1108 S W HIPPLE ST | Owned by City Y Owned by City - | PD 30 PD 30 RS-3 RS-3 RS-3 RT-4 RS-3 RT-4 RS-3 RS-3 RT-4 RM-5 RT-4 RT-4 RT-4 RT-4 RT-4 RT-4 RT-4 RT-4 | 28 WEST GARFIELD PARK 28 NEAR WEST SIDE 28 NEAR WEST SIDE 28 NEAR WEST SIDE 28 NEAR WEST SIDE 28 WEST GARFIELD PARK 28 AUSTIN 28 EAST GARFIELD PARK 28 EAST GARFIELD PARK 28 NEAR WEST SIDE NORTH LAWNDALE 28 NORTH LAWNDALE 28 NORTH LAWNDALE 28 WEST GARFIELD PARK 28 NORTH LAWNDALE 28 WEST GARFIELD PARK 28 ONTH LAWNDALE 28 WEST GARFIELD PARK 28 AUST GARFIELD PARK 28 A | Unverified Partially Verified Partially Verified Partially Verified Verified Verified Unverified | 4/11/2003 |
| 17-18-320-067-0000 17-18-320-030-0000 17-18-320-030-0000 16-10-403-017-0000 16-09-323-022-0000 16-09-313-004-0000 16-09-313-004-0000 16-10-100-036-00000 16-10-100-036-00000 16-10-106-0010-00000 16-10-106-010-00000 16-13-102-00000000000000000000000000000000 | 2128 W OGDEN AVE 2126 W OGDEN AVE 2134 W OGDEN AVE 4054 W CARROLL AVE 44 N LATROBE AVE 122 N LATROBE AVE 123 N LATROBE AVE 125 N LAPORTE AVE 4700 W SUPERIOR ST 4655 W HURON ST 4733 W ERIE ST 179 N CICERO AVE 2738 W LEXINGTON ST 3330 W ADAMS ST 1115 S ALBANY AVE 20 S SACRAMENTO BLVD 1413 S ASHLAND AVE 1048 W ROOSEVELT RD 43 S ALBANY AVE 1128 S SACRAMENTO BLVD 1413 S SACRAMENTO BLVD 1414 S RICHMOND ST 4359 W MONROE ST 4318 W WILCOX ST 4048 W ADAMS ST 410 W WILCOX ST 4048 W ADAMS ST 4218 W IACKSON BLVD 2850 W FLOURNOY ST 2810 W ROOSEVELT RD 343 S ABAMLIN BLVD 2850 W FLOURNOY ST 2810 W ROOSEVELT RD 343 S ABAMLIN BLVD 3108 W JACKSON BLVD | Owned by City Y Owned by City - | PD 30 PD 30 PD 30 RS-3 RS-3 RS-3 RT-4 RS-3 RS-3 RT-4 RS-3 RS-3 RT-4 RT-4 RT-4 RT-4 RT-4 RT-4 RT-4 RT-4 | 28 WEST GARFIELD PARK 28 NEAR WEST SIDE 28 NEAR WEST SIDE 28 NEAR WEST SIDE 28 WEST GARFIELD PARK 28 AUSTIN 28 EAST GARFIELD PARK 28 EAST GARFIELD PARK 28 EAST GARFIELD PARK 28 MEAR WEST SIDE 28 NORTH LAWNDALE 28 NORTH LAWNDALE 28 WEST GARFIELD PARK 28 NORTH LAWNDALE 28 WEST GARFIELD PARK 28 NORTH LAWNDALE 38 WEST GARFIELD PARK 38 NORTH LAWNDALE 38 NOR | Unverified Partially Verified Partially Verified Partially Verified Verified Verified Unverified Verified Verified Verified Verified Unverified | 4/11/2003 |
| 17-18-320-067-0000 17-18-320-030-0000 17-18-320-039-0000 16-10-403-017-0000 16-09-323-022-0000 16-09-313-004-0000 16-09-416-023-0000 16-10-100-036-0000 16-10-100-036-0000 16-10-106-009-0000 16-10-318-001-0000 16-13-3404-027-0000 16-13-3404-027-0000 16-13-326-005-0000 16-13-326-005-0000 16-13-326-005-0000 16-13-326-005-0000 16-13-326-005-0000 16-13-326-005-0000 16-13-326-005-0000 16-13-327-028-0000 16-13-328-029-0000 16-15-204-01-0000 16-15-213-027-0000 16-15-205-0000 16-15-205-0000 16-15-205-0000 16-15-213-027-0000 16-15-213-027-0000 16-15-213-027-0000 16-15-213-027-0000 16-15-213-027-0000 16-13-313-039-0000 16-13-313-039-0000 16-13-313-039-0000 16-13-313-039-0000 16-13-313-039-0000 16-13-313-039-0000 16-13-313-039-0000 16-13-311-038-0000 16-13-114-038-0000 | 2128 W OGDEN AVE 2126 W OGDEN AVE 2134 W OGDEN AVE 4054 W CARROLL AVE 44 N LATROBE AVE 223 N LATROBE AVE 152 N LAPORTE AVE 152 N LAPORTE AVE 4700 W SUPERIOR ST 4755 W ERIE ST 4733 W ERIE ST 179 N CICERO AVE 2738 W LEXINGTON ST 3530 W ADAMS ST 1115 S ALBANY AVE 20 S SACRAMENTO BLVD 30 S SACRAMENTO BLVD 1413 S ASHLAND AVE 3048 W ROOSEVELT RD 435 W WILCOX ST 4110 W WILCOX ST 4110 W WILCOX ST 4110 W WILCOX ST 4128 W JACKSON BLVD 2850 W FLOURNOY ST 2810 W FROOSEVELT RD 334 S HAMILIN BLVD 3108 W JACKSON BLVD 3108 W JACKSON BLVD 3108 W JACKSON BLVD 1108 S W HIPPLE ST | Owned by City Y Owned by City - | PD 30 PD 30 RS-3 RS-3 RS-3 RT-4 RS-3 RT-4 RS-3 RS-3 RT-4 RM-5 RT-4 RT-4 RT-4 RT-4 RT-4 RT-4 RT-4 RT-4 | 28 WEST GARFIELD PARK 28 NEAR WEST SIDE 28 NEAR WEST SIDE 28 NEAR WEST SIDE 28 NEAR WEST SIDE 28 WEST GARFIELD PARK 28 AUSTIN 28 EAST GARFIELD PARK 28 EAST GARFIELD PARK 28 NEAR WEST SIDE NORTH LAWNDALE 28 NORTH LAWNDALE 28 NORTH LAWNDALE 28 WEST GARFIELD PARK 28 NORTH LAWNDALE 28 WEST GARFIELD PARK 28 ONTH LAWNDALE 28 WEST GARFIELD PARK 28 AUST GARFIELD PARK 28 A | Unverified Partially Verified Partially Verified Partially Verified Verified Verified Unverified | 4/11/2003 |
| 17-18-320-067-0000 17-18-320-030-0000 17-18-320-030-0000 15-10-403-017-0000 16-09-323-022-0000 16-09-313-004-0000 16-10-100-036-0000 16-10-100-036-0000 16-10-106-010-0000 16-10-106-010-0000 16-13-3404-027-0000 16-13-3102-032-0000 16-13-326-006-0000 16-13-326-006-0000 16-13-326-006-0000 16-13-326-006-0000 16-13-327-028-0000 16-13-327-028-0000 16-13-328-009-0000 16-13-328-009-0000 16-15-204-001-0000 16-15-204-001-0000 16-15-211-028-0000 16-15-211-028-0000 16-15-211-028-0000 16-15-13-037-00000 16-15-13-037-00000 16-15-13-037-00000 16-15-13-037-00000 16-15-13-037-00000 16-13-13-13-03-00000 16-13-113-036-00000 16-13-113-036-00000 16-15-211-028-00000 16-15-211-028-00000 16-15-13-13-030-00000 16-15-13-13-030-00000 16-15-13-13-030-00000 16-15-13-13-030-00000 16-15-13-13-030-00000 16-15-13-13-0000000 | 2128 W OGDEN AVE 2126 W OGDEN AVE 2134 W OGDEN AVE 4054 W CARROLL AVE 44 N LATROBE AVE 223 N LATROBE AVE 122 N LAPORTE AVE 152 N LAPORTE AVE 4700 W SUPERIOR ST 4655 W HURON ST 4735 W ERIE ST 4733 W ERIE ST 179 N CICERO AVE 2738 W LEXINGTON ST 3530 W ADAMS ST 1115 S ALBANY AVE 20 S SACRAMENTO BLVD 304 S SACRAMENTO BLVD 1413 S ASHLAND AVE 3048 W ROOSEVELT RD 435 AUBANY AVE 1128 S SACRAMENTO BLVD 1140 S RICHMOND ST 4359 W MONROE ST 4318 W WILCOX ST 4018 W JACKSON BLVD 2850 W FLOURNOY ST 2810 W ROOSEVELT RD 334 S HAMILIN BLVD 3108 W JACKSON BLVD 2850 W FLOURNOY ST 2810 W ROOSEVELT RD 334 S HAMILIN BLVD 3108 W JACKSON BLVD 3108 W JACKSON BLVD 3148 S WHIPPLE ST 4156 W GLADYS AVE | Owned by City - Owned by City Y Owned by City Y Owned by City Y Owned by City - | PD 30 PD 30 RS-3 RS-3 RS-3 RT-4 RS-3 RT-4 RS-3 RT-4 RT-4 RT-4 RT-4 RT-4 RT-4 RT-4 RT-4 | 28 WEST GARFIELD PARK 28 NEAR WEST SIDE 28 NEAR WEST SIDE 28 NEAR WEST SIDE 28 WEST GARFIELD PARK 28 AUSTIN 28 EAST GARFIELD PARK 28 EAST GARFIELD PARK 28 EAST GARFIELD PARK 28 EAST GARFIELD PARK 28 NORTH LAWNDALE 28 WEST GARFIELD PARK 28 LAST GARFIELD PARK 28 LAST GARFIELD PARK 28 EAST GARFIELD PARK | Unverified Partially Verified Partially Verified Partially Verified Verified Verified Unverified Verified Verified Verified Verified Verified Unverified | 4/11/2003 |
| 17-18-320-067-0000 17-18-320-030-0000 17-18-320-039-0000 16-10-403-017-0000 16-09-323-022-0000 16-09-313-004-0000 16-09-416-023-0000 16-10-100-036-0000 16-10-106-009-0000 16-10-106-009-0000 16-13-18-001-0000 16-13-18-001-0000 16-13-326-006-0000 16-13-326-006-0000 16-13-326-006-0000 16-13-326-006-0000 16-13-326-006-0000 16-13-327-028-0000 16-13-327-028-0000 16-13-328-009-0000 16-13-328-009-0000 16-13-328-009-0000 16-13-328-009-0000 16-13-328-009-0000 16-13-328-009-0000 16-15-204-037-00000 16-15-204-037-00000 16-15-213-027-00000 16-15-213-027-00000 16-15-213-037-00000 16-13-313-039-00000 16-13-313-039-00000 16-13-313-039-00000 16-13-313-039-00000 16-13-313-039-00000 16-13-313-039-00000 16-13-313-039-00000 16-13-313-039-00000 16-13-113-036-00000 16-13-113-036-00000 16-15-1218-023-000000 16-11-113-05-000-000000 16-11-113-05-00000000000000000000000000000 | 2128 W OGDEN AVE 2126 W OGDEN AVE 2134 W OGDEN AVE 4054 W CARROLL AVE 44 N LATROBE AVE 223 N LATROBE AVE 152 N LAPORTE AVE 152 N LAPORTE AVE 152 N LAPORTE AVE 153 W ERIE ST 179 N CICERO AVE 2738 W ERIE ST 179 N CICERO AVE 2738 W LEXINGTON ST 3530 W ADAMS ST 1115 S ALBANY AVE 20 S SACRAMENTO BLVD 30 S SACRAMENTO BLVD 1413 S ASHLAND AVE 3048 W ROOSEVELT RD 43 S ALBANY AVE 1128 S SACRAMENTO BLVD 1140 S RICHMOND ST 4359 W MONROE ST 4318 W WILCOX ST 4110 W WILCOX ST 4018 W JACKSON BLVD 2850 W FLOURNOY ST 2810 W FLOURNOY ST 2810 W FLOURNOY ST 2810 W ROOSEVELT RD 334 S HAMILIN BLVD 3148 S WHIPPLE ST 4156 W GLADDYS AVE 271 N PULASKI RD 4028 W MAYPOLE AVE | Owned by City Y Owned by City S | PD 30 PD 30 RS-3 RS-3 RS-3 RT-4 RS-3 RT-4 RS-3 RS-3 RT-4 RM-5 RT-4 RT-4 RT-4 RT-4 RT-4 RT-4 RT-4 RT-4 | 28 WEST GARFIELD PARK 28 NEAR WEST SIDE 28 NEAR WEST SIDE 28 NEAR WEST SIDE 28 NEAR WEST SIDE 28 WEST GARFIELD PARK 28 AUSTIN 28 EAST GARFIELD PARK 28 EAST GARFIELD PARK 28 NEAR WEST SIDE NORTH LAWNDALE 28 NORTH LAWNDALE 28 NORTH LAWNDALE 28 WEST GARFIELD PARK 28 CAST GARFIELD PARK 28 AUST GARFIELD PARK 38 AUSTIN GARFIELD PARK 39 AUSTIN GARFIELD PARK 39 AUSTIN GARFIELD PARK 30 AUSTIN GARFIELD PARK 31 AUSTIN GARFIELD PARK 32 AUSTIN GARFIELD PARK 33 AUSTIN GARFIELD PARK 34 AUSTIN GARFIELD PARK 35 AUSTIN GARFIELD PARK 36 AUSTIN GARFIELD PARK 37 AUSTIN GARFIELD PARK 38 AUSTIN GAR | Unverified Partially Verified Partially Verified Partially Verified Verified Verified Unverified | 4/11/2003 |
| 17-18-320-067-0000 17-18-320-030-0000 17-18-320-030-0000 15-10-403-017-0000 16-09-323-022-0000 16-09-313-004-0000 16-10-100-036-0000 16-10-100-036-0000 16-10-106-010-0000 16-10-106-010-0000 16-11-38-001-0000 16-13-318-001-0000 16-13-3102-032-0000 16-13-3102-032-0000 16-13-326-006-0000 16-13-326-006-0000 16-13-326-006-0000 16-13-326-006-0000 16-13-327-028-0000 16-13-327-028-0000 16-13-328-009-0000 16-15-204-001-0000 16-15-204-001-0000 16-15-210-028-0000 16-15-13-02-0000 16-15-13-02-0000 16-15-13-03-0000 16-15-13-03-0000 16-15-13-03-0000 16-15-13-13-03-0000 16-15-13-13-03-0000 16-15-13-13-03-0000 16-15-13-13-03-0000 16-15-13-10-020000 16-15-11-028-0000 16-15-11-028-0000 16-15-11-028-0000 16-15-11-028-0000 16-15-11-028-0000 16-11-10-10-00000 16-15-11-00-000000 16-11-10-00-00000 16-11-10-00-00000 16-11-10-00-00000 16-11-10-00-00000 | 2128 W OGDEN AVE 2126 W OGDEN AVE 2134 W OGDEN AVE 4054 W CARROLL AVE 44 N LATROBE AVE 223 N LATROBE AVE 122 N LAPORTE AVE 152 N LAPORTE AVE 4700 W SUPERIOR ST 4655 W HURON ST 4735 W ERIE ST 4733 W ERIE ST 179 N CICERO AVE 2738 W LEXINGTON ST 3530 W ADAMS ST 1115 S ALBANY AVE 20 S SACRAMENTO BLVD 30 S SACRAMENTO BLVD 1413 S ASHLAND AVE 3048 W ROOSEVELT RD 43 S ALBANY AVE 1128 S SACRAMENTO BLVD 1140 S RICHMOND ST 4359 W MONROE ST 4318 W WILCOX ST 4018 W MILCOX ST 4018 W ADAMS ST 4218 W JACKSON BLVD 2850 W FLOURNOY ST 2810 W ROOSEVELT RD 334 S HAMILIN BLVD 3108 W JACKSON BLVD 2850 W FLOURNOY ST 2810 W ROOSEVELT RD 334 S HAMILIN BLVD 3108 W JACKSON BLVD 148 S WHIPPLE ST 4156 W GLADYS AVE 271 N PULASKI RD 4028 W MALPOLE AVE 3262 W WALNUT ST | Owned by City Y Owned by City - | PD 30 PD 30 RS-3 RS-3 RS-3 RT-4 RS-3 RT-4 RS-3 RT-4 RT-4 RT-4 RT-4 RT-4 RT-4 RT-4 RT-4 | 28 WEST GARFIELD PARK 28 NEAR WEST SIDE 28 NEAR WEST SIDE 28 NEAR WEST SIDE 28 WEST GARFIELD PARK 28 AUSTIN 28 EAST GARFIELD PARK 28 EAST GARFIELD PARK 28 EAST GARFIELD PARK 28 NORTH LAWNDALE 28 WEST GARFIELD PARK 28 LAST GARFIELD PARK 28 WEST GARFIELD PARK | Unverified Partially Verified Partially Verified Partially Verified Verified Verified Unverified Verified Verified Verified Verified Unverified Partially Verified Partially Verified | 4/11/2003 |
| 17-18-320-067-0000 17-18-320-030-0000 17-18-320-039-0000 16-10-403-017-0000 16-09-323-022-0000 16-09-313-004-0000 16-09-416-023-0000 16-10-100-0000 16-10-105-001-0000 16-10-106-009-0000 16-10-318-001-0000 16-13-3404-027-0000 16-13-3404-027-0000 16-13-326-006-0000 16-13-326-006-0000 16-13-326-038-0000 16-13-320-0000 16-13-320-0000 16-13-326-038-0000 16-13-326-038-0000 16-13-329-0000 16-13-329-0000 16-13-329-0000 16-13-329-0000 16-13-329-0000 16-13-329-0000 16-13-329-0000 16-13-329-0000 16-15-204-037-0000 16-15-204-037-0000 16-15-213-027-0000 16-15-213-037-0000 16-13-331-039-0000 16-13-331-036-0000 16-13-3114-030-0000 16-13-1305-004-0000 16-15-13-005-0000 16-13-1305-004-0000 16-15-13-05-004-0000 16-11-10-06-038-0000 16-11-10-06-038-0000 16-11-1410-06-0000 16-11-1410-06-00000 16-11-1410-06-038-0000 | 2128 W OGDEN AVE 2126 W OGDEN AVE 2134 W OGDEN AVE 4054 W CARROLL AVE 44 N LATROBE AVE 223 N LATROBE AVE 152 N LAPORTE AVE 152 N LAPORTE AVE 152 N LAPORTE AVE 153 W ERIE ST 179 N CICERO AVE 2738 W ERIE ST 179 N CICERO AVE 2738 W LEXINGTON ST 3530 W ADAMS ST 1115 S ALBANY AVE 20 S SACRAMENTO BLVD 1413 S ASHLAND AVE 30 S SACRAMENTO BLVD 1413 S ASHLAND AVE 128 S SACRAMENTO BLVD 1413 S ASHLAND AVE 128 S SACRAMENTO BLVD 1413 S ALBANY AVE 128 S SACRAMENTO BLVD 1413 S ALBANY AVE 128 S SACRAMENTO BLVD 1410 W ROOSEVELT RD 1435 W WILCOX ST 1410 W WILCOX ST 1410 W WILCOX ST 14218 W JACKSON BLVD 2850 W FLOURNOY ST 2810 W ROOSEVELT RD 334 S HAMILIN BLVD 3108 W JACKSON BLVD 148 S WHIPPLE ST 14156 W GLADYS AVE 271 N PULASKI RD 14028 W MAYPOLE AVE 3622 W WALNUT ST 1418 W LAKE ST | Owned by City Y Owned by City - | PD 30 PD 30 PD 30 RS-3 RS-3 RS-3 RT-4 RS-3 RS-3 RT-4 RS-3 RS-2 RT-4 RT-4 PD 896 C1-3 RT-4 RT-4 RT-4 RT-4 RT-4 RT-4 RT-4 RT-4 | 28 WEST GARFIELD PARK 28 NEAR WEST SIDE 28 NEAR WEST SIDE 28 NEAR WEST SIDE 28 WEST GARFIELD PARK 28 AUSTIN 29 AUSTIN 20 AUSTIN 20 AUSTIN 20 AUSTIN 21 AUSTIN 22 AUSTIN 23 AUSTIN 24 AUSTIN 25 AUSTIN 26 AUSTIN 27 AUSTIN 28 AUSTIN 28 AUSTIN 28 AUSTIN 28 EAST GARFIELD PARK 28 EAST GARFIELD PARK 28 EAST GARFIELD PARK 29 NORTH LAWNDALE 20 EAST GARFIELD PARK 20 WEST GARFIELD PARK 21 WEST GARFIELD PARK 22 WEST GARFIELD PARK 23 WEST GARFIELD PARK 24 WEST GARFIELD PARK 25 WEST GARFIELD PARK 26 WEST GARFIELD PARK 27 EAST GARFIELD PARK 28 WEST GARFIELD PARK 28 WEST GARFIELD PARK 28 EAST GARFIELD PARK 28 EAST GARFIELD PARK 28 EAST GARFIELD PARK 28 EAST GARFIELD PARK 28 WEST GARF | Unverified Partially Verified Partially Verified Partially Verified Verified Verified Unverified Verified Verified Verified Unverified | 4/11/2003 |
| 17-18-320-067-0000 17-18-320-030-0000 17-18-320-039-0000 16-10-403-017-0000 16-09-323-022-0000 16-09-313-004-0000 16-10-100-036-0000 16-10-100-036-0000 16-10-106-010-0000 16-10-106-010-0000 16-13-102-0000 16-13-302-0000 16-13-326-006-0000 16-13-326-006-0000 16-13-326-006-0000 16-13-326-006-0000 16-13-326-006-0000 16-13-326-006-0000 16-13-326-006-0000 16-13-326-006-0000 16-13-326-006-0000 16-13-326-006-0000 16-13-326-006-0000 16-13-326-006-0000 16-13-326-006-0000 16-13-328-009-0000 16-15-204-010-0000 16-15-204-010-0000 16-15-213-027-0000 16-15-213-027-0000 16-15-213-026-0000 16-15-13-10-0000 16-15-13-10-0000 16-13-13-03-0000 16-13-13-03-0000 16-13-13-03-0000 16-13-13-03-0000 16-13-13-03-0000 16-13-13-03-0000 16-13-13-03-0000 16-11-108-0000 16-11-108-00000 16-11-108-00000 16-10-406-038-0000 16-10-406-038-0000 | 2128 W OGDEN AVE 2126 W OGDEN AVE 2134 W OGDEN AVE 4054 W CARROLL AVE 44 N LATROBE AVE 223 N LATROBE AVE 152 N LAPORTE AVE 152 N LAPORTE AVE 152 N LAPORTE AVE 153 W ERIE ST 1733 W ERIE ST 1733 W ERIE ST 1733 W ERIE ST 1739 N CICERO AVE 2738 W LEXINGTON ST 3530 W ADAMS ST 1115 S ALBANY AVE 20 S SACRAMENTO BLVD 30 S SACRAMENTO BLVD 1413 S ASHLAND AVE 3048 W ROOSEVELT RD 43 S ALBANY AVE 1128 S SACRAMENTO BLVD 1140 S RICHMOND ST 4359 W MONNOE ST 4318 W WILCOX ST 4110 W WILCOX ST 4218 W JACKSON BLVD 2850 W FLOURNOY ST 2810 W ROOSEVELT RD 334 S HAMILIN BLVD 148 S WHIPPLE ST 158 W WILCOX ST 159 W JACKSON BLVD 148 S WHIPPLE ST 159 W GOOSEVELT RD 150 W JACKSON BLVD 148 S WHIPPLE ST 150 W GLADVS AVE 271 N PULASKI RD 16028 W MAYPOLE AVE 1628 W WALKE ST 1118 W LAKE ST 16124 W LAKE ST | Owned by City Y Owned by City S | PD 30 PD 30 RS-3 RS-3 RS-3 RT-4 RS-3 RS-3 RT-4 RS-3 RS-3 RT-4 RT-4 RT-4 RT-4 RT-4 RT-4 RT-4 RT-4 | 28 WEST GARFIELD PARK 28 NEAR WEST SIDE 28 NEAR WEST SIDE 28 NEAR WEST SIDE 28 WEST GARRIELD PARK 28 AUSTIN 29 AUSTIN 20 AUSTIN 20 AUSTIN 20 AUSTIN 21 AUSTIN 22 AUSTIN 23 AUSTIN 24 AUSTIN 25 AUSTIN 26 AUSTIN 27 AUSTIN 28 AUSTIN 29 AUSTIN 20 AUSTIN 20 AUSTIN 20 AUSTIN 21 AUSTIN 22 AUSTIN 23 AUSTIN 24 AUSTIN 25 AUSTIN 26 AUSTIN 27 AUSTIN 27 AUSTIN 28 AUSTIN 28 AUST GARFIELD PARK 28 WEST GARFIELD PARK 28 WEST GARFIELD PARK 28 AUST GARFIELD PARK 29 AUSTIN 20 AUSTIN 20 AUSTIN 21 AUSTIN 22 AUSTIN 23 AUSTIN 24 AUSTIN 25 AUSTIN 26 AUSTIN 27 AUSTIN 27 AUSTIN 28 AUSTIN 28 AUSTIN 29 AUSTIN 29 AUSTIN 20 AUSTIN 20 AUSTIN 20 AUSTIN 21 AUSTIN 21 AUSTIN 22 AUSTIN 23 AUSTIN 24 AUSTIN 25 AUSTIN 26 AUSTIN 27 AUSTIN 28 AUSTIN 28 AUSTIN 28 AUSTIN 28 AUSTIN 29 AUSTIN 20 AUSTIN 21 AUSTIN 22 AUSTIN 23 AUSTIN 24 AUSTIN 25 AUSTIN 26 AUSTIN 26 AUSTIN 27 AUSTIN 27 AUSTIN 28 AUSTIN 28 AUSTIN 28 AUSTIN 28 AUSTIN 29 AUSTIN 29 AUSTIN 20 AUSTIN 21 AUSTIN 21 AUSTIN 21 AUSTIN 21 AUSTIN 21 AUSTIN 28 AUSTIN 28 AUSTIN 28 AUSTIN 28 AUSTIN 29 AUSTIN 29 AUSTIN 20 AUSTIN | Unverified Partially Verified Partially Verified Partially Verified Verified Verified Unverified | 4/11/2003 |
| 17-18-320-067-0000 17-18-320-030-0000 17-18-320-030-0000 15-10-403-017-0000 16-09-323-022-0000 16-09-313-004-0000 16-10-100-036-0000 16-10-100-036-0000 16-10-106-010-0000 16-10-106-010-0000 16-10-138-001-0000 16-13-3404-027-0000 16-13-3404-027-0000 16-13-326-006-0000 16-13-326-006-0000 16-13-326-006-0000 16-13-326-006-0000 16-13-326-006-0000 16-13-327-028-0000 16-13-328-009-0000 16-13-328-009-0000 16-15-204-001-0000 16-15-210-028-0000 16-15-210-028-0000 16-15-210-028-0000 16-15-210-028-0000 16-15-11-028-0000 16-15-11-028-0000 16-15-11-028-0000 16-15-11-028-0000 16-15-11-028-0000 16-15-11-028-0000 16-11-10-06-00000 16-15-11-06-06-0000 16-11-10-06-00000 16-11-10-06-00000 16-11-10-06-00000 16-11-10-06-00000 16-11-10-06-038-00000 16-11-10-06-038-00000 16-11-10-06-038-00000 16-11-11-06-000000 16-11-11-05-000000 16-11-11-05-00000001 16-11-0406-038-00000 | 2128 W OGDEN AVE 2126 W OGDEN AVE 2134 W OGDEN AVE 4054 W CARROLL AVE 44 N LATROBE AVE 223 N LATROBE AVE 122 N LAPORTE AVE 152 N LAPORTE AVE 4700 W SUPERIOR ST 4655 W HURON ST 4735 W ERIE ST 4733 W ERIE ST 179 N CICERO AVE 2738 W LEXINGTON ST 3530 W ADAMS ST 1115 S ALBANY AVE 20 S SACRAMENTO BLVD 304 S SACRAMENTO BLVD 1413 S ASHLAND AVE 3048 W ROOSEVELT RD 43 S ALBANY AVE 1128 S SACRAMENTO BLVD 1140 S RICHMOND ST 4359 W MONROE ST 4318 W WILCOX ST 4010 W WILCOX ST 4010 W WILCOX ST 4011 W WILCOX ST 4018 W ADAMS ST 4218 W JACKSON BLVD 1880 W FLOURNOY ST 2810 W ROOSEVELT RD 334 S HAMLIN BLVD 3108 W JACKSON BLVD 1881 W JACKSON BLVD 1883 W HOURNOY ST 2810 W ROOSEVELT RD 334 S HAMLIN BLVD 3108 W JACKSON BLVD 1881 W JACKSON BLVD 1882 W JACKSON BLVD 1883 W HIPPLE ST 4156 W GLADYS AVE 271 N PULASKI RD 4028 W MAYPOLE AVE 3262 W WALNUT ST 4118 W LAKE ST 41218 W LAKE ST | Owned by City Y Owned by City - | PD 30 PD 30 RS-3 RS-3 RS-3 RT-4 RS-3 RT-4 RS-3 RT-4 RT-4 RT-4 RT-4 RT-4 RT-4 RT-4 RT-4 | 28 WEST GARFIELD PARK 28 NEAR WEST SIDE 28 NEAR WEST SIDE 28 NEAR WEST SIDE 28 WEST GARFIELD PARK 28 AUSTIN 29 AUSTIN 20 AUSTIN 20 AUSTIN 20 AUSTIN 21 AUSTIN 22 AUSTIN 23 AUSTIN 24 AUSTIN 25 AUSTIN 26 AUSTIN 27 AUSTIN 28 AUSTIN 28 AUSTIN 28 EAST GARFIELD PARK 28 EAST GARFIELD PARK 29 EAST GARFIELD PARK 20 NORTH LAWNDALE 20 NORTH LAWNDALE 21 NORTH LAWNDALE 22 NORTH LAWNDALE 23 NORTH LAWNDALE 24 NORTH LAWNDALE 25 NORTH LAWNDALE 26 NORTH LAWNDALE 27 NORTH LAWNDALE 28 WEST GARFIELD PARK 28 WEST GARFIELD PARK 29 WEST GARFIELD PARK 20 WEST GARFIELD PARK 21 WEST GARFIELD PARK 22 EAST GARFIELD PARK 23 WEST GARFIELD PARK 24 EAST GARFIELD PARK 25 EAST GARFIELD PARK 26 WEST GARFIELD PARK 27 WEST GARFIELD PARK 28 WEST GARFIELD PARK 29 WEST GARFIELD PARK 29 WEST GARFIELD PARK 29 WEST GARFIELD PARK 29 WEST GARFIELD PARK 20 WEST GARFIELD PARK 29 WEST GARFIELD PARK 20 WEST | Unverified Partially Verified Partially Verified Partially Verified Verified Verified Unverified Verified Verified Verified Verified Unverified | 4/11/2003 |
| 17-18-320-067-0000 17-18-320-030-0000 17-18-320-039-0000 16-10-403-017-0000 16-09-323-022-0000 16-09-313-004-0000 16-10-100-036-0000 16-10-100-036-0000 16-10-106-010-0000 16-10-106-010-0000 16-13-102-0000 16-13-302-0000 16-13-326-006-0000 16-13-326-006-0000 16-13-326-006-0000 16-13-326-006-0000 16-13-326-006-0000 16-13-326-006-0000 16-13-326-006-0000 16-13-326-006-0000 16-13-326-006-0000 16-13-326-006-0000 16-13-326-006-0000 16-13-326-006-0000 16-13-326-006-0000 16-13-328-009-0000 16-15-204-010-0000 16-15-204-010-0000 16-15-213-027-0000 16-15-213-027-0000 16-15-213-026-0000 16-15-13-10-0000 16-15-13-10-0000 16-13-13-03-0000 16-13-13-03-0000 16-13-13-03-0000 16-13-13-03-0000 16-13-13-03-0000 16-13-13-03-0000 16-13-13-03-0000 16-11-108-0000 16-11-108-00000 16-11-108-00000 16-10-406-038-0000 16-10-406-038-0000 | 2128 W OGDEN AVE 2126 W OGDEN AVE 2134 W OGDEN AVE 4054 W CARROLL AVE 44 N LATROBE AVE 223 N LATROBE AVE 152 N LAPORTE AVE 152 N LAPORTE AVE 152 N LAPORTE AVE 153 W ERIE ST 1733 W ERIE ST 1733 W ERIE ST 1733 W ERIE ST 1739 N CICERO AVE 2738 W LEXINGTON ST 3530 W ADAMS ST 1115 S ALBANY AVE 20 S SACRAMENTO BLVD 30 S SACRAMENTO BLVD 1413 S ASHLAND AVE 3048 W ROOSEVELT RD 43 S ALBANY AVE 1128 S SACRAMENTO BLVD 1140 S RICHMOND ST 4359 W MONNOE ST 4318 W WILCOX ST 4110 W WILCOX ST 4218 W JACKSON BLVD 2850 W FLOURNOY ST 2810 W ROOSEVELT RD 334 S HAMILIN BLVD 148 S WHIPPLE ST 158 W WILCOX ST 159 W JACKSON BLVD 148 S WHIPPLE ST 159 W GOOSEVELT RD 150 W JACKSON BLVD 148 S WHIPPLE ST 150 W GLADVS AVE 271 N PULASKI RD 16028 W MAYPOLE AVE 1628 W WALKE ST 1118 W LAKE ST 16124 W LAKE ST | Owned by City Y Owned by City S | PD 30 PD 30 RS-3 RS-3 RS-3 RT-4 RS-3 RS-3 RT-4 RS-3 RS-3 RT-4 RT-4 RT-4 RT-4 RT-4 RT-4 RT-4 RT-4 | 28 WEST GARFIELD PARK 28 NEAR WEST SIDE 28 NEAR WEST SIDE 28 NEAR WEST SIDE 28 WEST GARRIELD PARK 28 AUSTIN 29 AUSTIN 20 AUSTIN 20 AUSTIN 20 AUSTIN 21 AUSTIN 22 AUSTIN 23 AUSTIN 24 AUSTIN 25 AUSTIN 26 AUSTIN 27 AUSTIN 28 AUSTIN 29 AUSTIN 20 AUSTIN 20 AUSTIN 20 AUSTIN 21 AUSTIN 22 AUSTIN 23 AUSTIN 24 AUSTIN 25 AUSTIN 26 AUSTIN 27 AUSTIN 27 AUSTIN 28 AUSTIN 28 AUST GARFIELD PARK 28 WEST GARFIELD PARK 28 WEST GARFIELD PARK 28 AUST GARFIELD PARK 29 AUSTIN 20 AUSTIN 20 AUSTIN 21 AUSTIN 22 AUSTIN 23 AUSTIN 24 AUSTIN 25 AUSTIN 26 AUSTIN 27 AUSTIN 27 AUSTIN 28 AUSTIN 28 AUSTIN 29 AUSTIN 29 AUSTIN 20 AUSTIN 20 AUSTIN 20 AUSTIN 21 AUSTIN 21 AUSTIN 22 AUSTIN 23 AUSTIN 24 AUSTIN 25 AUSTIN 26 AUSTIN 27 AUSTIN 28 AUSTIN 28 AUSTIN 28 AUSTIN 28 AUSTIN 29 AUSTIN 20 AUSTIN 21 AUSTIN 22 AUSTIN 23 AUSTIN 24 AUSTIN 25 AUSTIN 26 AUSTIN 26 AUSTIN 27 AUSTIN 27 AUSTIN 28 AUSTIN 28 AUSTIN 28 AUSTIN 28 AUSTIN 29 AUSTIN 29 AUSTIN 20 AUSTIN 21 AUSTIN 21 AUSTIN 21 AUSTIN 21 AUSTIN 21 AUSTIN 28 AUSTIN 28 AUSTIN 28 AUSTIN 28 AUSTIN 29 AUSTIN 29 AUSTIN 20 AUSTIN | Unverified Partially Verified Partially Verified Partially Verified Verified Verified Unverified | 4/11/2003 |
| 17-18-320-067-0000 17-18-320-030-0000 17-18-320-030-0000 15-10-403-017-0000 16-09-323-022-0000 16-09-313-004-0000 16-10-100-036-0000 16-10-100-036-0000 16-10-106-010-0000 16-10-106-010-0000 16-10-138-001-0000 16-13-3404-027-0000 16-13-3404-027-0000 16-13-326-006-0000 16-13-326-006-0000 16-13-326-006-0000 16-13-326-006-0000 16-13-326-006-0000 16-13-327-028-0000 16-13-328-009-0000 16-13-328-009-0000 16-15-204-001-0000 16-15-210-028-0000 16-15-210-028-0000 16-15-210-028-0000 16-15-210-028-0000 16-15-11-028-0000 16-15-11-028-0000 16-15-11-028-0000 16-15-11-028-0000 16-15-11-028-0000 16-15-11-028-0000 16-11-10-06-00000 16-15-11-06-06-0000 16-11-10-06-00000 16-11-10-06-00000 16-11-10-06-00000 16-11-10-06-00000 16-11-10-06-038-00000 16-11-10-06-038-00000 16-11-10-06-038-00000 16-11-11-06-000000 16-11-11-05-000000 16-11-11-05-00000001 16-11-0406-038-00000 | 2128 W OGDEN AVE 2126 W OGDEN AVE 2134 W OGDEN AVE 4054 W CARROLL AVE 44 N LATROBE AVE 223 N LATROBE AVE 122 N LAPORTE AVE 152 N LAPORTE AVE 4700 W SUPERIOR ST 4655 W HURON ST 4735 W ERIE ST 4733 W ERIE ST 179 N CICERO AVE 2738 W LEXINGTON ST 3530 W ADAMS ST 1115 S ALBANY AVE 20 S SACRAMENTO BLVD 304 S SACRAMENTO BLVD 1413 S ASHLAND AVE 3048 W ROOSEVELT RD 43 S ALBANY AVE 1128 S SACRAMENTO BLVD 1140 S RICHMOND ST 4359 W MONROE ST 4318 W WILCOX ST 4010 W WILCOX ST 4010 W WILCOX ST 4011 W WILCOX ST 4018 W ADAMS ST 4218 W JACKSON BLVD 1880 W FLOURNOY ST 2810 W ROOSEVELT RD 334 S HAMLIN BLVD 3108 W JACKSON BLVD 1881 W JACKSON BLVD 1883 W HOURNOY ST 2810 W ROOSEVELT RD 334 S HAMLIN BLVD 3108 W JACKSON BLVD 1881 W JACKSON BLVD 1882 W JACKSON BLVD 1883 W HIPPLE ST 4156 W GLADYS AVE 271 N PULASKI RD 4028 W MAYPOLE AVE 3262 W WALNUT ST 4118 W LAKE ST 41218 W LAKE ST | Owned by City Y Owned by City - | PD 30 PD 30 RS-3 RS-3 RS-3 RT-4 RS-3 RT-4 RS-3 RT-4 RT-4 RT-4 RT-4 RT-4 RT-4 RT-4 RT-4 | 28 WEST GARFIELD PARK 28 NEAR WEST SIDE 28 NEAR WEST SIDE 28 NEAR WEST SIDE 28 WEST GARFIELD PARK 28 AUSTIN 29 AUSTIN 20 AUSTIN 20 AUSTIN 20 AUSTIN 21 AUSTIN 22 AUSTIN 23 AUSTIN 24 AUSTIN 25 AUSTIN 26 AUSTIN 27 AUSTIN 28 AUSTIN 28 EAST GARFIELD PARK 28 EAST GARFIELD PARK 28 EAST GARFIELD PARK 29 NORTH LAWNDALE 20 NORTH LAWNDALE 20 NORTH LAWNDALE 21 NORTH LAWNDALE 22 NORTH LAWNDALE 23 NORTH LAWNDALE 24 WEST GARFIELD PARK 25 WEST GARFIELD PARK 26 WEST GARFIELD PARK 27 WEST GARFIELD PARK 28 WEST GARFIELD PARK 28 WEST GARFIELD PARK 29 WEST GARFIELD PARK 20 WEST GARFIELD PARK 21 WEST GARFIELD PARK 22 EAST GARFIELD PARK 23 WEST GARFIELD PARK 24 WEST GARFIELD PARK 25 WEST GARFIELD PARK 26 WEST GARFIELD PARK 27 WEST GARFIELD PARK 28 WEST GARFIELD PARK 29 WEST GARFIELD PARK 29 WEST GARFIELD PARK 20 WEST GARFIELD PARK 29 WEST GARFIELD PARK 20 WEST GARFIELD PARK 29 WEST GARFIELD PARK 20 WEST GARFIELD P | Unverified Partially Verified Partially Verified Partially Verified Verified Verified Unverified Verified Verified Verified Verified Unverified | 4/11/2003 |
| 17-18-320-067-0000 17-18-320-030-0000 17-18-320-039-0000 16-10-403-017-0000 16-09-323-022-0000 16-09-313-004-0000 16-09-416-023-0000 16-10-106-003-0000 16-10-106-009-0000 16-10-106-009-0000 16-13-3404-027-0000 16-13-3404-027-0000 16-13-326-006-0000 16-13-326-006-0000 16-13-326-038-0000 16-13-326-038-0000 16-13-326-038-0000 16-13-326-038-0000 16-13-326-038-0000 16-13-326-038-0000 16-13-326-038-0000 16-13-328-029-0000 16-13-328-029-0000 16-13-328-029-0000 16-15-204-037-0000 16-15-204-037-0000 16-15-213-037-0000 16-13-3114-038-0000 16-13-3114-038-0000 16-13-3105-004-0000 16-13-3105-004-0000 16-13-1306-0000 16-13-1306-0000 16-13-1306-0000 16-13-1306-0000 16-13-1306-0000 16-13-1306-0000 16-13-1306-0000 16-13-1306-0000 16-11-410-06-038-0000 16-10-405-037-0000 16-11-410-75-00000 16-11-410-75-00000 16-11-410-75-00000 16-11-410-75-00000 16-11-410-75-00000 16-11-410-75-00000 16-11-410-75-00000 16-11-410-75-00000 16-11-410-75-00000 16-11-410-75-00000 16-11-410-75-00000 16-11-410-75-00000 16-11-410-75-00000 16-11-410-75-00000 16-11-410-75-00000 16-11-410-75-00000 16-11-410-75-000000 | 2128 W OGDEN AVE 2126 W OGDEN AVE 2134 W OGDEN AVE 4054 W CARROLL AVE 44 N LATROBE AVE 223 N LATROBE AVE 152 N LAPORTE AVE 152 N LAPORTE AVE 152 N LAPORTE AVE 152 N LAPORTE AVE 153 W ERIE ST 179 N CICERO AVE 2738 W ERIE ST 179 N CICERO AVE 2738 W LEXINGTON ST 3530 W ADAMS ST 1115 S ALBANY AVE 20 S SACRAMENTO BLVD 30 S SACRAMENTO BLVD 1413 S ASHLAND AVE 3048 W ROOSEVELT RD 43 S ALBANY AVE 1128 S SACRAMENTO BLVD 1140 S RICHMOND ST 4359 W MONROE ST 4318 W WILCOX ST 4010 W MONROE ST 4318 W JACKSON BLVD 2850 W FLOURNOY ST 2810 W ROOSEVELT RD 334 S HAMILIN BLVD 148 S WHIPPLE ST 1416 W GLADYS AVE 217 N PULASKI RD 4028 W MAYPOLE AVE 4250 W WALNUT ST 4118 W LAKE ST 4118 W LAKE ST 4118 W LAKE ST 4121 N W LAKE ST 4121 N KEDZIE AVE | Owned by City Y Owned by City S | PD 30 PD 30 PD 30 RS-3 RS-3 RS-3 RT-4 RS-3 RS-3 RT-4 RS-3 RS-2 RT-4 RT-4 PD 896 C1-3 RT-4 RT-4 RT-4 RT-4 RT-4 RT-4 RT-4 RT-4 | 28 WEST GARFIELD PARK 28 NEAR WEST SIDE 28 NEAR WEST SIDE 28 NEAR WEST SIDE 28 NEAR WEST SIDE 28 WEST GARFIELD PARK 28 AUSTIN 28 EAST GARFIELD PARK 28 EAST GARFIELD PARK 28 EAST GARFIELD PARK 28 EAST GARFIELD PARK 28 NORTH LAWNDALE 28 EAST GARFIELD PARK 28 NORTH LAWNDALE 28 EAST GARFIELD PARK 28 WEST GARFIELD PARK 28 EAST GARFIELD PARK 28 WEST GARFIELD PARK 29 WEST GARFIELD PARK 29 WEST GARFIELD PARK 20 WEST GARFIELD P | Unverified Partially Verified Partially Verified Partially Verified Verified Verified Unverified | 4/11/2003 |
| 17-18-320-067-0000 17-18-320-030-0000 17-18-320-039-0000 16-10-403-017-0000 16-09-323-022-0000 16-09-313-004-0000 16-10-100-036-0000 16-10-100-036-0000 16-10-106-010-0000 16-10-106-010-0000 16-13-102-0000 16-13-304-027-0000 16-13-3102-027-0000 16-13-3102-007-0000 16-13-326-006-0000 16-13-326-006-0000 16-13-326-006-0000 16-13-326-006-0000 16-13-326-006-0000 16-13-326-006-0000 16-13-326-006-0000 16-13-326-006-0000 16-13-326-006-0000 16-13-326-006-0000 16-13-326-006-0000 16-13-326-006-0000 16-15-204-010-0000 16-15-204-011-0000 16-15-204-011-0000 16-15-213-0000 16-15-13-10-0000 16-15-13-10-0000 16-15-13-10-0000 16-11-11-036-0000 16-11-11-036-0000 16-11-11-036-0000 16-11-11-036-0000 16-11-14-08-070-0000 16-11-14-08-070-0000 16-11-413-05-00000 16-11-413-05-00000 16-11-413-05-00000 16-11-413-05-00000 16-11-413-05-00000 16-11-413-05-00000 16-11-413-05-00000 16-11-413-05-00000 16-11-413-05-00000 16-11-413-05-00000 16-11-413-05-00000 16-11-413-05-00000 16-11-413-05-00000 16-11-413-05-00000 16-11-413-05-00000 16-11-413-05-00000 16-11-413-05-00000 16-11-413-05-00000 16-11-413-05-00000 16-11-413-05-00000 16-11-413-05-00000 16-11-413-05-00000 16-11-413-05-00000 16-11-413-05-00000 16-11-413-05-00000 16-11-413-05-00000 | 2128 W OGDEN AVE 2126 W OGDEN AVE 2134 W OGDEN AVE 4054 W CARROLL AVE 44 N LATROBE AVE 223 N LATROBE AVE 152 N LAPORTE AVE 152 N LAPORTE AVE 152 N LAPORTE AVE 153 W ERIE ST 1733 W ERIE ST 1733 W ERIE ST 1733 W ERIE ST 1733 W LEXINGTON ST 3530 W ADAMS ST 1115 S ALBANY AVE 20 S SACRAMENTO BLVD 30 S SACRAMENTO BLVD 1413 S ASHLAND AVE 3048 W ROOSEVELT RD 43 S ALBANY AVE 1128 S SACRAMENTO BLVD 1140 S RICHMOND ST 4359 W MONNOE ST 4318 W WILCOX ST 4318 W WILCOX ST 4318 W JACKSON BLVD 2850 W FLOURNOY ST 2810 W | Owned by City Y Owned by City S | PD 30 PD 30 RS-3 RS-3 RS-3 RT-4 RS-3 RT-4 RS-3 RT-4 RT-4 RT-4 RT-4 RT-4 RT-4 RT-4 RT-4 | 28 WEST GARFIELD PARK 28 NEAR WEST SIDE 28 NEAR WEST SIDE 28 NEAR WEST SIDE 28 NEAR WEST SIDE 28 WEST GARRIELD PARK 28 AUSTIN 28 EAST GARFIELD PARK 28 NORTH LAWNDALE 28 EAST GARFIELD PARK 28 NORTH LAWNDALE 28 NORTH LAWNDALE 28 WEST GARFIELD PARK 28 AUST GARFIELD PARK 28 WEST GARFIELD PARK 28 AUST GARFIELD PARK 28 AUST GARFIELD PARK 28 EAST GARFIELD PARK 28 EAST GARFIELD PARK 28 EAST GARFIELD PARK 28 WEST GARFIELD PARK 29 WEST GARFIELD PARK 29 WEST GARFIELD PARK 29 WEST GARFIELD PARK 20 WEST GARFIELD PARK 20 WEST GARFIE | Unverified Partially Verified Partially Verified Partially Verified Verified Verified Unverified | 4/11/2003 |

| 16-15-115-026-0000 | 4450 W JACKSON BLVD | Owned by City | - | RT-4 | 28 WEST GARFIELD PARK | Unverified | - |
|--------------------|-----------------------------------|---------------|---|---------|------------------------|--------------------|--------------|
| 16-14-220-017-0000 | 324 S SPAULDING AVE | Owned by City | - | RM-5 | 28 EAST GARFIELD PARK | Unverified | |
| 16-15-103-016-0000 | 4458 W MONROE ST | | - | RT-4 | 28 WEST GARFIELD PARK | Unverified | |
| 16-16-208-009-0000 | 4853 W ADAMS ST | | - | RT-4 | 28 AUSTIN | Unverified | - |
| 16-12-328-011-0000 | 3127 W WARREN BLVD | Owned by City | _ | RM-5 | 28 EAST GARFIELD PARK | Unverified | _ |
| 16-10-420-036-0000 | 4124 W WASHINGTON BLVD | Owned by City | _ | RT-4 | 28 WEST GARFIELD PARK | Partially Verified | 5/12/1987 - |
| 16-11-413-050-0000 | 3212 W WASHINGTON BLVD | | - | B3-3 | 28 EAST GARFIELD PARK | | |
| | | | - | | | Partially Verified | 7/9/2018 - |
| 16-11-413-056-0000 | 3201 W MAYPOLE AVE | Owned by City | - | B3-3 | 28 EAST GARFIELD PARK | Verified | 8/17/2000 - |
| 16-10-417-022-0000 | 212 N PULASKI RD | Owned by City | - | B3-2 | 28 WEST GARFIELD PARK | Unverified | - |
| 16-10-417-006-0000 | 223 N KEYSTONE AVE | Owned by City | - | RT-4 | 28 WEST GARFIELD PARK | Unverified | - |
| 16-10-402-031-0000 | 4116 W CARROLL AVE | Owned by City | - | RS-3 | 28 WEST GARFIELD PARK | Unverified | - |
| 16-10-401-028-0000 | 4236 W CARROLL AVE | Owned by City | - | RS-3 | 28 WEST GARFIELD PARK | Unverified | - |
| 16-10-413-019-0000 | 218 N KILDARE AVE | Owned by City | - | RT-4 | 28 WEST GARFIELD PARK | Unverified | |
| 16-24-209-047-0000 | 2604 W OGDEN AVE | Owned by City | _ | PD 1430 | 28 NORTH LAWNDALE | Partially Verified | _ |
| 16-13-329-015-0000 | 1143 S RICHMOND ST | Owned by City | _ | C1-3 | 28 NORTH LAWNDALE | Verified | 1/27/1976 - |
| 16-13-331-015-0000 | 1143 S MOZART ST | Owned by City | _ | RT-4 | 28 NORTH LAWNDALE | Partially Verified | 9/25/1969 - |
| | 5056 W WASHINGTON BLVD | | | RT-4 | 28 AUSTIN | Unverified | 3/23/1303 |
| 16-09-422-019-0000 | | Owned by City | - | | | | - |
| 16-09-424-006-0000 | 4839 W WEST END AVE | Owned by City | - | RT-4 | 28 AUSTIN | Unverified | - |
| 16-09-425-030-0000 | 5132 W MADISON ST | Owned by City | - | B3-2 | 28 AUSTIN | Unverified | - |
| 16-10-105-003-0000 | 4651 W HURON ST | | - | M1-1 | 28 AUSTIN | Unverified | - |
| 16-10-106-011-0000 | 4731 W ERIE ST | Owned by City | - | RS-3 | 28 AUSTIN | Unverified | - |
| 16-10-318-005-0000 | 4739 W MAYPOLE AVE | Owned by City | - | RS-3 | 28 AUSTIN | Unverified | - |
| 17-19-213-043-0000 | 1802 W 14TH ST | Owned by City | - | PD 30 | 28 NEAR WEST SIDE | Verified | 8/1/1968 - |
| 16-09-403-032-0000 | 5152 W FULTON ST | Owned by City | - | B1-1 | 28 AUSTIN | Unverified | |
| 16-11-408-070-0000 | 3254 W WALNUT ST | Owned by City | - | RT-4 | 28 EAST GARFIELD PARK | Verified | 3/1/1978 - |
| 16-13-330-005-0000 | 1133 S FRANCISCO AVE | Owned by City | _ | RT-4 | 28 NORTH LAWNDALE | Unverified | - |
| 16-13-317-017-0000 | 3017 W ARTHINGTON ST | Owned by City | _ | RT-4 | 28 EAST GARFIELD PARK | Unverified | _ |
| 16-13-307-008-0000 | 2841 W FLOURNOY ST | | - | RT-4 | 28 EAST GARFIELD PARK | Unverified | |
| | 4013 W JACKSON BLVD | | | | | | |
| 16-15-219-017-0000 | | Owned by City | - | RT-4 | 28 WEST GARFIELD PARK | Unverified | - |
| 16-15-220-034-0000 | 4326 W VAN BUREN ST | Owned by City | - | RT-4 | 28 WEST GARFIELD PARK | Unverified | - |
| 16-15-224-030-0000 | 4336 W CONGRESS PKWY | Owned by City | - | RT-4 | 28 WEST GARFIELD PARK | Unverified | - |
| 16-13-309-002-0000 | 745 S ALBANY AVE | Owned by City | - | RT-4 | 28 EAST GARFIELD PARK | Unverified | - |
| 16-13-309-031-0000 | 3040 W POLK ST | Owned by City | - | RT-4 | 28 EAST GARFIELD PARK | Unverified | - |
| 16-14-206-002-0000 | 3359 W MONROE ST | Owned by City | - | RM-5 | 28 EAST GARFIELD PARK | Unverified | |
| 16-15-210-022-0000 | 4103 W WILCOX ST | Owned by City | _ | RT-4 | 28 WEST GARFIELD PARK | Unverified | _ |
| 16-15-210-042-0000 | 4106 W ADAMS ST | | _ | RT-4 | 28 WEST GARFIELD PARK | Unverified | _ |
| 16-15-211-029-0000 | 4046 W ADAMS ST | | _ | RT-4 | 28 WEST GARFIELD PARK | Unverified | |
| 16-13-331-008-0000 | 1123 S MOZART ST | Owned by City | | RT-4 | 28 NORTH LAWNDALE | Unverified | |
| 16-13-331-008-0000 | 1133 S MOZART ST | | | RT-4 | | | |
| | | Owned by City | - | | 28 NORTH LAWNDALE | Unverified | - |
| 16-13-331-013-0000 | 1135 S MOZART ST | Owned by City | - | RT-4 | 28 NORTH LAWNDALE | Unverified | - |
| 16-14-108-002-0000 | 3947 W JACKSON BLVD | Owned by City | - | B3-2 | 28 WEST GARFIELD PARK | Unverified | - |
| 16-15-214-002-0000 | 4153 W ADAMS ST | Owned by City | - | RT-4 | 28 WEST GARFIELD PARK | Unverified | |
| 16-15-217-043-0000 | 4206 W GLADYS AVE | Owned by City | - | RT-4 | 28 WEST GARFIELD PARK | Unverified | - |
| 16-15-217-044-0000 | 4200 W GLADYS AVE | Owned by City | - | RT-4 | 28 WEST GARFIELD PARK | Unverified | |
| 16-13-112-027-0000 | 3140 W JACKSON BLVD | Owned by City | - | RM-5 | 28 EAST GARFIELD PARK | Unverified | - |
| 16-15-123-004-0000 | 4531 W GLADYS AVE | Owned by City | _ | RT-4 | 28 WEST GARFIELD PARK | Unverified | _ |
| 16-14-113-004-0000 | 3839 W VAN BUREN ST | Owned by City | _ | RM-5 | 28 WEST GARFIELD PARK | Unverified | |
| 16-13-113-020-0000 | 140 S ALBANY AVE | Owned by City | | RT-4 | 28 EAST GARFIELD PARK | Unverified | |
| 16-13-331-031-0000 | 1144 S CALIFORNIA AVE | Owned by City | | C1-3 | 28 NORTH LAWNDALE | Verified | 8/10/1970 - |
| | | | - | | | | 8/10/1970 - |
| 16-11-411-066-0000 | 3334 W LAKE ST | Owned by City | - | M1-3 | 28 EAST GARFIELD PARK | Unverified | |
| 16-10-411-032-0000 | 4010 W MAYPOLE AVE | Owned by City | - | B3-2 | 28 WEST GARFIELD PARK | Partially Verified | 8/20/1976 - |
| 16-11-408-061-0000 | 3310 W WALNUT ST | Owned by City | - | RT-4 | 28 EAST GARFIELD PARK | Unverified | - |
| 16-11-408-062-0000 | 3308 W WALNUT ST | Owned by City | - | RT-4 | 28 EAST GARFIELD PARK | Unverified | - |
| 16-11-407-043-0000 | 3416 W WALNUT ST | Owned by City | - | RT-4 | 28 EAST GARFIELD PARK | Unverified | |
| 16-11-400-017-0000 | 3500 W CARROLL AVE | Owned by City | - | RT-4 | 28 EAST GARFIELD PARK | Partially Verified | 7/15/1981 - |
| 16-11-305-019-0000 | 256 N HARDING AVE | Owned by City | _ | M1-2 | 28 WEST GARFIELD PARK | Unverified | _ |
| 16-11-402-004-0000 | 3356 W CARROLL AVE | Owned by City | _ | M1-2 | 28 EAST GARFIELD PARK | Unverified | _ |
| 16-11-412-032-0000 | 3209 W LAKE ST | Owned by City | _ | C1-3 | 28 EAST GARFIELD PARK | Unverified | |
| 16-14-215-005-0000 | 3456 W FIFTH AVE | | | B3-3 | 28 EAST GARFIELD PARK | Unverified | |
| | | Owned by City | - | | | | - |
| 16-15-100-013-0000 | 4711 W MADISON ST | Owned by City | - | C2-2 | 28 AUSTIN | Unverified | - |
| 16-16-202-049-0000 | 22 S CICERO AVE | ,, | - | B3-2 | 28 AUSTIN | Unverified | - |
| 16-14-221-001-0000 | 339 S HOMAN AVE | | - | RM-5 | 28 EAST GARFIELD PARK | Unverified | - |
| 16-11-312-022-0000 | 3852 W MADISON ST | Owned by City | - | B3-3 | 28 WEST GARFIELD PARK | Unverified | - |
| 16-10-414-046-0000 | 204 N KEELER AVE | Owned by City | - | RT-4 | 28 WEST GARFIELD PARK | Unverified | |
| 16-24-207-033-0000 | 1347 S FAIRFIELD AVE | Owned by City | - | PD 49 | 28 NORTH LAWNDALE | Unverified | - |
| 16-10-406-008-0000 | 4141 W CARROLL AVE | Owned by City | - | RS-3 | 28 WEST GARFIELD PARK | Unverified | |
| 16-10-405-009-0000 | 4237 W CARROLL AVE | Owned by City | - | RS-3 | 28 WEST GARFIELD PARK | Unverified | - |
| 16-10-405-016-0000 | 4221 W CARROLL AVE | | _ | RS-3 | 28 WEST GARFIELD PARK | Unverified | _ |
| 16-11-405-042-0000 | 318 N KEDZIE AVE | Owned by City | _ | B3-2 | 28 EAST GARFIELD PARK | Partially Verified | 1/6/1989 - |
| 16-10-402-022-0000 | 4138 W CARROLL AVE | | - | RS-3 | 28 WEST GARFIELD PARK | Unverified | 1,0,1365 |
| 16-10-401-032-0000 | 4226 W CARROLL AVE | Owned by City | _ | RS-3 | 28 WEST GARFIELD PARK | Unverified | - |
| | | | | | | | |
| 17-17-113-004-0000 | 1228 W COTTAGE PL | | Υ | RM-5 | 28 NEAR WEST SIDE | Partially Verified | - |
| 16-24-207-034-0000 | 1351 S FAIRFIELD AVE | Owned by City | - | PD 49 | 28 NORTH LAWNDALE | Unverified | - |
| 16-24-207-074-0000 | 1364 S WASHTENAW AVE | Owned by City | - | PD 49 | 28 NORTH LAWNDALE | Unverified | - |
| 16-13-412-013-0000 | 2737 W POLK ST | | - | RT-4 | 28 EAST GARFIELD PARK | Verified | 5/22/1978 - |
| 16-11-411-052-0000 | 3207 W WALNUT ST | Owned by City | - | B3-2 | 28 EAST GARFIELD PARK | Verified | 3/24/1982 - |
| 16-11-411-002-0000 | 3355 W WALNUT ST | Owned by City | - | B3-3 | 28 EAST GARFIELD PARK | Partially Verified | 11/21/1972 - |
| 16-09-313-005-0000 | 221 N LATROBE AVE | Owned by City | - | RS-3 | 28 AUSTIN | Unverified | |
| 16-09-426-002-0000 | 5047 W WASHINGTON BLVD | Owned by City | - | RT-4 | 28 AUSTIN | Unverified | - |
| 16-10-103-039-0000 | 4602 W HURON ST | Owned by City | - | M1-1 | 28 AUSTIN | Unverified | _ |
| 16-10-327-018-0000 | 4401 W WEST END AVE | Owned by City | _ | RT-4 | 28 WEST GARFIELD PARK | Unverified | _ |
| 16-10-104-039-0000 | 4700 W ERIE ST | Owned by City | _ | RS-3 | 28 AUSTIN | Unverified | _ |
| 16-10-104-039-0000 | 4/00 W ERIE ST 4655 W HURON ST | | - | M1-1 | 28 AUSTIN 28 AUSTIN | Unverified | - |
| | | | - | | | | 40/44/4072 |
| 16-13-326-001-0000 | 1101 S ALBANY AVE | Owned by City | - | RT-4 | 28 NORTH LAWNDALE | Partially Verified | 10/11/1972 - |
| 17-19-213-039-0000 | 1812 W 14TH ST | Owned by City | - | PD 30 | 28 NEAR WEST SIDE | Verified | 5/28/1976 - |
| 16-09-400-013-0000 | 5158 W LAKE ST | , , | - | C1-3 | 28 AUSTIN | Unverified | - |
| 16-13-112-016-0000 | 3148 W JACKSON BLVD | | - | RM-5 | 28 EAST GARFIELD PARK | Unverified | - |
| 16-13-412-012-0000 | 2739 W POLK ST | Owned by City | - | RT-4 | 28 EAST GARFIELD PARK | Verified | 7/14/1975 - |
| 16-13-112-028-0000 | 3134 W JACKSON BLVD | Owned by City | - | RM-5 | 28 EAST GARFIELD PARK | Verified | 10/7/1997 - |
| 16-13-306-003-0000 | 705 S SACRAMENTO BLVD | Owned by City | - | RT-4 | 28 EAST GARFIELD PARK | Verified | 3/24/1982 - |
| 16-15-215-028-0000 | 4052 W JACKSON BLVD | | - | RT-4 | 28 WEST GARFIELD PARK | Partially Verified | 12/9/1975 - |
| 16-13-326-004-0000 | 1109 S ALBANY AVE | Owned by City | _ | RT-4 | 28 NORTH LAWNDALE | Partially Verified | 11/17/1969 - |
| | 1125 S FRANCISCO AVE | | _ | RT-4 | 28 NORTH LAWNDALE | Unverified | 11/11/1309 - |
| 16-13-330-002-0000 | | Owned by City | - | | | | - |
| 17-19-110-008-0000 | 1319 S HEATH AVE | Owned by City | | RS-3 | 28 NEAR WEST SIDE | Unverified | |
| 17-20-116-008-0000 | 1419 S ASHLAND AVE | | - | PD 896 | 28 NEAR WEST SIDE | Unverified | - |
| 16-13-107-014-0000 | 3137 W MONROE ST | Owned by City | - | RM-5 | 28 EAST GARFIELD PARK | Unverified | - |
| 16-13-326-026-0000 | 1122 S WHIPPLE ST | Owned by City | - | RT-4 | 28 NORTH LAWNDALE | Unverified | = = |
| 16-13-326-033-0000 | 1140 S WHIPPLE ST | Owned by City | - | RT-4 | 28 NORTH LAWNDALE | Unverified | |
| 16-13-101-018-0000 | 37 S ALBANY AVE | Owned by City | - | RT-4 | 28 EAST GARFIELD PARK | Unverified | |
| 16-15-132-049-0000 | 4436 W HARRISON ST | Owned by City | - | C1-2 | 28 WEST GARFIELD PARK | Unverified | - |
| 16-15-201-026-0000 | 4236 W MONROE ST | Owned by City | - | RT-4 | 28 WEST GARFIELD PARK | Unverified | - |
| | | | | | | | |
| | | | | | | | |

| 46 45 000 004 0000 | | | | | | |
|-----------------------------------------------------------------------------------------------------------------------------------------------------------------------------------------------------------------------------------------------------------------------------------------------------------------------------------------------------------------------------------------------------------------------------------------------------------------------------------------------------------------------------------------------------------------------------------------------------------------------------------------------------------------------------------------------------------------------------------------------------------------------------------------------------------------------------------------------------------------------------------------------------------------------------------------------------------------------------------------------------------------------------------------------------------------------------------------------------------|---------------------------------------------------------------------------------------------------------------------------------------------------------------------------------------------------------------------------------------------------------------------------------------------------------------------------------------------------------------------------------------------------------------------------------------------------------------------------------------------------------------------------------------------------------------------------------------------------------------------------------------------------------------------------------------------------------------------------------------------------------------------------------------------------------------------------------------------------------------------------------------------------------------------------------------------------------------------------------------------------------------------------------------------------------------------------------------------------------------------------------------------------------------------------------------------------------------------------------------------------------------------------------------------------------------------------------------------------------------------------------------------------------------------------------------------------------------------------------------------------------------------|---------------------------------------------------------------------------------------------------------------------------------------------------------------------------------------------------------------------------------------------------------------------------------------------------------------------------------------------------------------------------------------------------------------------------------------------------------------------------------------------------------------------------------------------------------------------------------------------------------------------------------------------------------------------------------------------------------------------------------------------------------------------------------------------------------------------------------------------------------------------------------------------------------------------------------------------------------------------------------------------------------------------------------------------------------------------------------------------------------------------------------------------------------------------------------------------------------------------------------------------------------------------------------------------------------------------------|-------------------------------------------------------------------------------------------------------------------------------------------------------------------------------------------------------------------------------------------------------------------------------------------------------------------------------------------------------------------------------------------------------------------------------------------------------------------------------------------------------------------------------------------------------------------------------------------------------------------------------------------------------------------------------------------------------------------------------------------------------------------------------------------------------------------------------------------------------------------------------------------------------------------------------------------------------------------------------------------------------------------------------------------------------------------------------------------------------------------------------------------------------------------------------------------------------------------------------------------------------------------------------------------------------------------------------------------------------------------------------------------------------------------------------------------------------------------------------------------------------|--------------------------------------------------------------------------------------------------------------------------------------------------------------------------------------------------------------------------------------------------------------------------------------------------------------------------------------------------------------------------------------------------------------------------------------------------------------------------------------------------------------------------------------------------------------------------------------------------------------------------------------------------------------------------------------------------------------------------------------------------------------------------------------------------------------------------------------------------------------------------------------------------------------------------------------------------------------------------------------------------------------------------------------------------------------------------------------------------------------------------------------------------------------------------------------------------------------------------------------------------------------------------------------------------------------------------------------------------------------------------------------------------------------------------------------------------------------------------------------------------------------------------------------------------------------------------------------------------------------------------------------------------------------------------------------------------------------------------------------------------------------------------------------------------------------------------------------------------------------------------------------------------------------------------------------------------------------------------------------------------------------------------------------------------------------------------------------------------------------------------------|------------------------------------------------------------------------------------------------------------------------------------------------------------------------------------------------------------------------------------------------------------------------------------------------------------------------------------------------------------------------------------------------------------------------------------------------------------------------------------------------------------------------------------------------------------------------------------------------------------------------------------------------------------------------------------------------------------------------------------------------------------------------------------------------------------------------------------------------------------------------------------------------------------------------------------------------|------------------------------------------------------------------------------------------------------------------------------------------------------------|
| 16-15-223-001-0000 | 4059 W GLADYS AVE | Owned by City - | RT-4 | 28 WEST GARFIELD PARK | Unverified | - |
| 16-14-106-006-0000 | 3927 W ADAMS ST | Owned by City - | RM-5 | 28 WEST GARFIELD PARK | Unverified | - |
| 16-15-205-028-0000 | 4240 W WILCOX ST | Owned by City - | RT-4 | 28 WEST GARFIELD PARK | Unverified | - |
| 16-15-208-029-0000 16-15-211-021-0000 | 4344 W ADAMS ST 4009 W WILCOX ST | Owned by City - | RT-4 RT-4 | 28 WEST GARFIELD PARK 28 WEST GARFIELD PARK | Unverified Unverified | |
| | | Owned by City - Owned by City - | RT-4 | | | |
| 16-13-331-007-0000 16-13-404-025-0000 | 1121 S MOZART ST 2742 W LEXINGTON ST | Owned by City - Owned by City - | RT-4 | 28 NORTH LAWNDALE 28 EAST GARFIELD PARK | Unverified Unverified | |
| 16-15-211-046-0000 | 4000 W ADAMS ST | Owned by City - | B3-2 | 28 WEST GARFIELD PARK | Unverified | |
| 16-15-214-026-0000 | 4148 W JACKSON BLVD | Owned by City - | RT-4 | 28 WEST GARFIELD PARK | Unverified | |
| 16-14-110-022-0000 | 3948 W VAN BUREN ST | Owned by City - | RM-5 | 28 WEST GARFIELD PARK | Unverified | |
| 16-13-400-018-0000 | 2716 W FLOURNOY ST | Owned by City - | RT-4 | 28 EAST GARFIELD PARK | Unverified | |
| 16-15-120-023-0000 | 323 S KILBOURN AVE | Owned by City - | RT-4 | 28 WEST GARFIELD PARK | Unverified | _ |
| 16-15-124-045-0000 | 356 S KOSTNER AVE | Owned by City - | RT-4 | 28 WEST GARFIELD PARK | Unverified | |
| 16-14-206-003-0000 | 3357 W MONROE ST | Owned by City - | RM-5 | 28 EAST GARFIELD PARK | Verified | 8/12/1969 - |
| 16-11-411-068-0000 | 3320 W LAKE ST | Owned by City - | M1-3 | 28 EAST GARFIELD PARK | Unverified | - |
| 16-11-410-035-0000 | 3426 W LAKE ST | Owned by City - | M1-3 | 28 EAST GARFIELD PARK | Unverified | - |
| 16-11-410-032-0000 | 3436 W LAKE ST | Owned by City - | M1-3 | 28 EAST GARFIELD PARK | Unverified | - |
| 16-11-410-013-0000 | 3431 W WALNUT ST | Owned by City - | RT-4 | 28 EAST GARFIELD PARK | Unverified | |
| 16-11-308-011-0000 | 3835 W MAYPOLE AVE | Owned by City - | RM-5 | 28 WEST GARFIELD PARK | Unverified | |
| 16-10-406-046-0000 | 4132 W LAKE ST | Owned by City - | PMD 9 | 28 WEST GARFIELD PARK | Verified | 1/25/1966 - |
| 16-13-307-023-0000 | 712 S CALIFORNIA AVE | Owned by City - | B3-2 | 28 EAST GARFIELD PARK | Verified | 1/14/1988 - |
| 16-11-409-023-0000 | 3536 W LAKE ST | Owned by City - | M1-3 | 28 EAST GARFIELD PARK | Verified | 12/7/1995 - |
| 16-11-411-077-0000 | 210 N KEDZIE AVE | Owned by City - | C1-3 | 28 EAST GARFIELD PARK | Unverified | |
| 16-11-411-056-0000 | 3356 W LAKE ST | Owned by City - | B3-3 | 28 EAST GARFIELD PARK | Unverified | |
| 16-11-411-074-0000 | 3256 W LAKE ST | Owned by City - | M1-3 | 28 EAST GARFIELD PARK | Verified | 11/16/1999 - |
| 16-11-411-060-0000 | 3348 W LAKE ST | Owned by City - | B3-3 | 28 EAST GARFIELD PARK | Unverified | - |
| 16-12-300-014-0000 16-11-400-016-0000 | 356 N KEDZIE AVE 344 N ST LOUIS AVE | Owned by City - | M1-2 RT-4 | 28 EAST GARFIELD PARK 28 EAST GARFIELD PARK | Unverified Unverified | |
| | | Owned by City - | | | | - |
| 16-11-402-005-0000 16-13-329-034-0000 | 3354 W CARROLL AVE 2916 W ROOSEVELT RD | Owned by City - Owned by City - | M1-2 C1-3 | 28 EAST GARFIELD PARK 28 NORTH LAWNDALE | Unverified Verified | 11/30/1999 - |
| 16-15-107-012-0000 | 4427 W MONROE ST | Owned by City - | RT-4 | 28 WEST GARFIELD PARK | Unverified | 11/30/1999 - |
| 16-10-424-014-0000 | 4115 W WASHINGTON BLVD | Owned by City - | RT-4 | 28 WEST GARFIELD PARK | Partially Verified | 2/18/1986 - |
| 16-11-310-019-0000 | 3815 W WEST END AVE | Owned by City - | RM-5 | 28 WEST GARFIELD PARK | Unverified | 2/10/1300 |
| 16-10-421-003-0000 | 129 N KARLOV AVE | Owned by City - | RT-4 | 28 WEST GARFIELD PARK | Unverified | |
| 16-11-308-015-0000 | 3825 W MAYPOLE AVE | Owned by City - | RM-5 | 28 WEST GARFIELD PARK | Partially Verified | 10/30/1980 - |
| 16-10-405-004-0000 | 4253 W CARROLL AVE | Owned by City - | RS-3 | 28 WEST GARFIELD PARK | Unverified | 10/30/1300 |
| 16-10-405-020-0000 | 4211 W CARROLL AVE | Owned by City - | RS-3 | 28 WEST GARFIELD PARK | Unverified | |
| 16-10-402-018-0000 | 4148 W CARROLL AVE | Owned by City - | RS-3 | 28 WEST GARFIELD PARK | Unverified | _ |
| 16-10-402-027-0000 | 4126 W CARROLL AVE | Owned by City - | RS-3 | 28 WEST GARFIELD PARK | Unverified | _ |
| 16-10-401-031-0000 | 4228 W CARROLL AVE | Owned by City - | RS-3 | 28 WEST GARFIELD PARK | Unverified | _ |
| 16-11-402-001-0000 | 353 N HOMAN AVE | Owned by City - | M1-2 | 28 EAST GARFIELD PARK | Unverified | _ |
| 17-18-320-041-0000 | 2138 W OGDEN AVE | Owned by City Y | PD 30 | 28 NEAR WEST SIDE | Partially Verified | |
| 17-18-320-040-0000 | 2136 W OGDEN AVE | Owned by City Y | PD 30 | 28 NEAR WEST SIDE | Partially Verified | |
| 17-18-309-070-0000 | 2131 W LEXINGTON ST | Owned by City Y | PD 30 | 28 NEAR WEST SIDE | Partially Verified | - |
| 17-18-309-067-0000 | 2133 W LEXINGTON ST | Owned by City Y | PD 30 | 28 NEAR WEST SIDE | Partially Verified | - |
| 16-24-207-037-0000 | 1359 S FAIRFIELD AVE | Owned by City - | PD 49 | 28 NORTH LAWNDALE | Unverified | - |
| 16-24-207-072-0000 | 1354 S WASHTENAW AVE | Owned by City - | PD 49 | 28 NORTH LAWNDALE | Unverified | - |
| 16-24-207-073-0000 | 1358 S WASHTENAW AVE | Owned by City - | PD 49 | 28 NORTH LAWNDALE | Unverified | |
| 17-18-320-068-0000 | 2132 W OGDEN AVE | Owned by City Y | PD 30 | 28 NEAR WEST SIDE | Partially Verified | - |
| 16-13-404-024-0000 | 2744 W LEXINGTON ST | Owned by City - | RT-4 | 28 EAST GARFIELD PARK | Verified | 11/27/1992 - |
| 16-09-315-026-0000 | 130 N LOTUS AVE | Owned by City - | RT-4 | | Unverified | |
| 10 05 515 020 0000 | 130 N LOTOS AVE | Owned by City | 101-4 | 28 AUSTIN | Uliverilleu | |
| 16-09-316-006-0000 | 149 N LOTUS AVE | Owned by City - | RS-3 | 28 AUSTIN 28 AUSTIN | Unverified | - |
| | | | | | | |
| 16-09-316-006-0000 | 149 N LOTUS AVE | Owned by City - | RS-3 | 28 AUSTIN | Unverified | |
| 16-09-316-006-0000 16-09-418-017-0000 | 149 N LOTUS AVE 166 N LA CROSSE AVE | Owned by City - Owned by City - | RS-3 RT-4 | 28 AUSTIN 28 AUSTIN | Unverified Unverified | |
| 16-09-316-006-0000 16-09-418-017-0000 16-10-103-040-0000 | 149 N LOTUS AVE 166 N LA CROSSE AVE 4604 W HURON ST | Owned by City - Owned by City - Owned by City - | RS-3 RT-4 M1-1 | 28 AUSTIN 28 AUSTIN 28 AUSTIN | Unverified Unverified Unverified | |
| 16-09-316-006-0000 16-09-418-017-0000 16-10-103-040-0000 16-10-326-040-0000 | 149 N LOTUS AVE 166 N LA CROSSE AVE 4604 W HURON ST 4502 W WASHINGTON BLVD 4645 W LAKE ST 4409 W LAKE ST | Owned by City - Owned by City - Owned by City - Owned by City - | RS-3 RT-4 M1-1 RT-4 | 28 AUSTIN 28 AUSTIN 28 AUSTIN 28 WEST GARFIELD PARK | Unverified Unverified Unverified Unverified Verified Unverified | 3/1/2000 |
| 16-09-316-006-0000 16-09-418-017-0000 16-10-103-040-0000 16-10-326-040-0000 16-10-311-008-0000 16-10-315-005-0000 | 149 N LOTUS AVE 166 N LA CROSSE AVE 4604 W HURON ST 4502 W WASHINGTON BLVD 4645 W LAKE ST 4409 W LAKE ST 4648 W MAYPOLE AVE | Owned by City - | RS-3 RT-4 M1-1 RT-4 PMD 9 PMD 9 M1-2 | 28 AUSTIN 28 AUSTIN 28 AUSTIN 28 WEST GARFIELD PARK 28 AUSTIN 28 WEST GARFIELD PARK 28 AUSTIN | Unverified Unverified Unverified Unverified Verified Unverified Unverified | - - |
| 16-09-316-006-0000 16-09-418-017-0000 16-10-103-040-0000 16-10-326-040-0000 16-10-311-008-0000 16-10-311-008-0000 16-10-315-005-0000 17-19-213-037-0000 | 149 N LOTUS AVE 166 N LA CROSSE AVE 4604 W HURON ST 4502 W WASHINGTON BLVD 4645 W LAKE ST 4409 W LAKE ST 4648 W MAYPOLE AVE 1816 W 14TH ST | Owned by City | RS-3 RT-4 M1-1 RT-4 PMD 9 PMD 9 M1-2 PD 30 | 28 AUSTIN 28 AUSTIN 28 AUSTIN 28 WEST GARFIELD PARK 28 AUSTIN 28 WEST GARFIELD PARK 28 AUSTIN 28 NEAR WEST SIDE | Unverified Unverified Unverified Unverified Verified Unverified Unverified Verified | 4/23/1968 - |
| 16-09-316-006-0000 16-09-418-017-0000 16-10-103-040-0000 16-10-326-040-0000 16-10-309-001-0000 16-10-311-008-0000 16-10-315-005-0000 17-19-213-037-0000 16-15-215-031-0000 | 149 N LOTUS AVE 166 N LA CROSSE AVE 4604 W HURON ST 4502 W WASHINGTON BLVD 4645 W LAKE ST 4648 W LAKE ST 4648 W MAYPOLE AVE 1816 W 14TH ST 4040 W JACKSON BLVD | Owned by City - | RS-3 RT-4 M1-1 RT-4 PMD 9 PMD 9 M1-2 PD 30 RT-4 | 28 AUSTIN 28 AUSTIN 28 AUSTIN 28 WEST GARFIELD PARK 28 AUSTIN 28 WEST GARFIELD PARK 28 AUSTIN 28 NEAR WEST SIDE 28 WEST GARFIELD PARK | Unverified Unverified Unverified Unverified Verified Unverified Unverified Verified Verified Verified | - - - 4/23/1968 - 8/16/1999 - |
| 16-09-316-006-0000 16-09-418-017-0000 16-10-103-040-0000 16-10-326-040-0000 16-10-309-001-0000 16-10-315-005-0000 17-19-213-037-0000 16-15-215-031-0000 16-13-313-005-0000 | 149 N LOTUS AVE 166 N LA CROSSE AVE 4604 W HURON ST 4502 W WASHINGTON BLVD 4645 W LAKE ST 46409 W LAKE ST 4648 W MAYPOLE AVE 1816 W 14TH ST 4040 W JACKSON BLVD 3049 W POLK ST | Owned by City | RS-3 RT-4 M1-1 RT-4 PMD 9 PMD 9 M1-2 PD 30 RT-4 RT-4 | 28 AUSTIN 28 AUSTIN 28 AUSTIN 28 WEST GARFIELD PARK 28 AUSTIN 28 WEST GARFIELD PARK 28 AUSTIN 28 NEAR WEST GARFIELD PARK 28 WEST GARFIELD PARK 28 WEST GARFIELD PARK 28 EAST GARFIELD PARK | Unverified Unverified Unverified Unverified Verified Unverified Unverified Verified Verified Verified Verified | - - 4/23/1968 - 8/16/1999 - 2/26/1991 - |
| 16-09-316-006-0000 16-09-418-017-0000 16-10-103-040-0000 16-10-326-040-0000 16-10-311-008-0000 16-10-311-008-0000 17-19-213-037-0000 16-15-215-031-0000 16-13-313-305-0000 16-10-403-018-0000 | 149 N LOTUS AVE 166 N LA CROSSE AVE 4604 W HURON ST 4502 W WASHINGTON BLVD 4645 W LAKE ST 4409 W LAKE ST 4648 W MAYPOLE AVE 1816 W 14TH ST 4040 W JACKSON BLVD 3049 W POLK ST 4052 W CARROLL AVE | Owned by City | RS-3 RT-4 M1-1 RT-4 PMD 9 PMD 9 M1-2 PD 30 RT-4 RT-4 | 28 AUSTIN 28 AUSTIN 28 AUSTIN 28 WEST GARFIELD PARK 28 AUSTIN 28 WEST GARFIELD PARK 28 AUSTIN 28 NEAR WEST SIDE 28 WEST GARFIELD PARK 28 EAST GARFIELD PARK 28 EAST GARFIELD PARK 28 WEST GARFIELD PARK 28 WEST GARFIELD PARK | Unverified Unverified Unverified Unverified Verified Unverified Unverified Verified Verified Verified Verified Verified Verified | - 4/23/1968 - 8/16/1999 - 2/26/1991 - 10/30/1980 - |
| 16-09-316-006-0000 16-09-418-017-0000 16-10-103-040-0000 16-10-326-040-0000 16-10-309-001-0000 16-10-311-008-0000 16-10-315-005-0000 17-19-213-037-0000 16-13-313-005-0000 16-13-313-005-0000 16-10-403-018-0000 16-15-203-033-0000 | 149 N LOTUS AVE 166 N LA CROSSE AVE 4604 W HURON ST 4502 W WASHINGTON BLVD 4645 W LAKE ST 4648 W LAKE ST 4648 W MAYPOLE AVE 1816 W 14TH ST 4040 W JACKSON BLVD 3049 W POLK ST 4052 W CARROLL AVE 4012 W MONROE ST | Owned by City - | RS-3 RT-4 M1-1 RT-4 PMD 9 M1-2 PD 30 RT-4 RT-4 RS-3 RT-4 | 28 AUSTIN 28 AUSTIN 28 AUSTIN 28 WEST GARFIELD PARK 28 AUSTIN 28 WEST GARFIELD PARK 28 AUSTIN 28 NEAR WEST SIDE 28 WEST GARFIELD PARK 28 EAST GARFIELD PARK 28 WEST GARFIELD PARK 28 WEST GARFIELD PARK 28 WEST GARFIELD PARK | Unverified Unverified Unverified Unverified Verified Unverified Unverified Verified Verified Verified Verified Verified Verified | 4/23/1968 - 8/16/1999 - 2/26/1991 - 10/30/1980 - 7/10/1980 - |
| 16-09-316-006-0000 16-09-418-017-0000 16-10-9418-017-0000 16-10-326-040-0000 16-10-309-001-0000 16-10-315-005-0000 17-19-213-037-0000 16-13-313-005-0000 16-13-313-005-0000 16-15-215-031-0000 16-15-225-031-0000 16-15-225-031-0000 16-15-2220-018-0000 | 149 N LOTUS AVE 166 N LA CROSSE AVE 4604 W HURON ST 4502 W WASHINGTON BLVD 4645 W LAKE ST 46409 W LAKE ST 4648 W MAYPOLE AVE 1816 W 14TH ST 4040 W JACKSON BLVD 3049 W POLK ST 4052 W CARROLL AVE 4012 W MONROE ST 4311 W GLADYS AVE | Owned by City | RS-3 RT-4 M1-1 RT-4 PMD 9 PMD 9 M1-2 PD 30 RT-4 RT-4 RS-3 RT-4 | 28 AUSTIN 28 AUSTIN 28 AUSTIN 28 WEST GARFIELD PARK 28 AUSTIN 28 WEST GARFIELD PARK 28 AUSTIN 28 WEST GARFIELD PARK 28 AUSTIN 28 NEAR WEST GARFIELD PARK 28 WEST GARFIELD PARK | Unverified Unverified Unverified Unverified Verified Unverified Unverified Verified Verified Verified Verified Verified Verified Verified Verified Verified | - 4/23/1968 - 8/16/1999 - 2/26/1991 - 10/30/1980 - |
| 16-09-316-006-0000 16-09-418-017-0000 16-10-9418-017-0000 16-10-326-040-0000 16-10-309-001-0000 16-10-311-008-0000 16-10-315-005-0000 17-19-213-037-0000 16-15-215-031-0000 16-13-313-005-0000 16-15-203-033-0000 16-15-203-038-0000 17-17-113-051-0000 | 149 N LOTUS AVE 166 N LA CROSSE AVE 4604 W HURON ST 4502 W WASHINGTON BLVD 4645 W LAKE ST 4409 W LAKE ST 4409 W LAKE ST 4648 W MAYPOLE AVE 1816 W 14TH ST 4040 W JACKSON BLVD 3049 W POLK ST 4052 W CARROLL AVE 4012 W MONROE ST 4311 W GLADYS AVE 1251 W ADAMS ST | Owned by City | RS-3 RT-4 M1-1 RT-4 PMD 9 PMD 9 M1-2 PD 30 RT-4 RT-4 RS-3 RT-4 RT-4 M1-3 | 28 AUSTIN 28 AUSTIN 28 AUSTIN 28 WEST GARFIELD PARK 28 AUSTIN 28 WEST GARFIELD PARK 28 AUSTIN 28 NEAR WEST SIDE 28 WEST GARFIELD PARK 28 EAST GARFIELD PARK 28 WEST GARFIELD PARK 28 NEAR WEST SIDE | Unverified Unverified Unverified Unverified Verified Unverified Unverified Verified Verified Verified Verified Verified Verified Verified Unverified Verified Verified Unverified Unverified | 4/23/1968 - 8/16/1999 - 2/26/1991 - 10/30/1980 - 7/10/1980 - |
| 16-09-316-006-0000 16-09-418-017-0000 16-10-103-040-0000 16-10-326-040-0000 16-10-309-001-0000 16-10-311-008-0000 16-10-315-005-0000 17-19-213-037-0000 16-13-313-005-0000 16-13-313-005-0000 16-15-220-018-0000 16-15-220-018-0000 17-17-13-28-050-0000 17-17-328-050-0000 | 149 N LOTUS AVE 166 N LA CROSSE AVE 4604 W HURON ST 4502 W WASHINGTON BLVD 4645 W LAKE ST 4648 W LAKE ST 4648 W MAYPOLE AVE 1816 W 14TH ST 4040 W JACKSON BLVD 3049 W POLK ST 4052 W CARROLL AVE 4012 W MONROE ST 4311 W GLADYS AVE 1251 W ADAMS ST 1411 W FILLMORE ST | Owned by City | RS-3 RT-4 M1-1 RT-4 PMD 9 PMD 9 M1-2 PD 30 RT-4 RT-4 RS-3 RT-4 RT-4 RT-4 | 28 AUSTIN 28 AUSTIN 28 AUSTIN 28 WEST GARFIELD PARK 28 AUSTIN 28 WEST GARFIELD PARK 28 AUSTIN 28 NEAR WEST SIDE 28 WEST GARFIELD PARK 28 EAST GARFIELD PARK 28 WEST GARFIELD PARK 28 NEAR WEST SIDE 28 NEAR WEST SIDE | Unverified Unverified Unverified Unverified Verified Unverified Verified Unverified Unverified | 4/23/1968 - 8/16/1999 - 2/26/1991 - 10/30/1980 - 7/10/1980 - |
| 16-09-316-006-0000 16-09-418-017-0000 16-10-103-040-0000 16-10-326-040-0000 16-10-399-001-0000 16-10-315-005-0000 17-19-213-037-0000 16-13-313-005-0000 16-13-313-005-0000 16-15-220-018-0000 16-15-220-018-0000 17-17-173-805-00000 17-17-173-805-00000 17-18-312-067-00000 17-18-312-067-00000 | 149 N LOTUS AVE 166 N LA CROSSE AVE 4604 W HURON ST 4502 W WASHINGTON BLVD 46458 W LAKE ST 4648 W MAYPOLE AVE 181 EW 14TH ST 4040 W LAKESON BLVD 3049 W POLK ST 4052 W CARROLL AVE 4012 W MONROE ST 4311 W GLADYS AVE 1251 W ADAMS ST 1411 W FILLMORE ST 2126 W POLK ST | Owned by City | RS-3 RT-4 M1-1 RT-4 PMD 9 PMD 9 PM1-2 PD 30 RT-4 RT-4 RS-3 RT-4 RT-4 M1-3 RT-4 | 28 AUSTIN 28 AUSTIN 28 AUSTIN 28 WEST GARFIELD PARK 28 AUSTIN 28 WEST GARFIELD PARK 28 AUSTIN 28 WEST GARFIELD PARK 28 AUSTIN 28 NEAR WEST SIDE 28 WEST GARFIELD PARK 28 EAST GARFIELD PARK 28 WEST GARFIELD PARK 28 NEAR WEST SIDE 28 NEAR WEST SIDE 28 NEAR WEST SIDE | Unverified Unverified Unverified Unverified Verified Unverified Unverified Verified Verified Verified Verified Verified Verified Verified Unverified Unverified Unverified Unverified Unverified | 4/23/1968 - 8/16/1999 - 2/26/1991 - 10/30/1980 - 7/10/1980 - |
| 16-09-316-006-0000 16-09-418-017-0000 16-10-9418-017-0000 16-10-326-040-0000 16-10-309-001-0000 16-10-311-008-0000 16-10-315-005-0000 17-19-213-037-0000 16-15-215-031-0000 16-13-313-005-0000 16-15-203-033-0000 16-15-203-033-0000 16-17-17-132-051-0000 17-17-132-051-0000 17-17-328-050-0000 17-18-312-067-0000 16-13-311-008-0000 | 149 N LOTUS AVE 166 N LA CROSSE AVE 4604 W HURON ST 4502 W WASHINGTON BLVD 4645 W LAKE ST 4409 W LAKE ST 4409 W LAKE ST 4040 W JACKSON BLVD 3049 W POLK ST 4052 W CARROLL AVE 4012 W MONROE ST 4311 W GLADYS AVE 1251 W ADAMS ST 1411 W FILLMORE ST 1216 W POLK ST 226 W POLK ST | Owned by City | RS-3 RT-4 M1-1 RT-4 PMD 9 PMD 9 M1-2 PD 30 RT-4 RS-3 RT-4 M1-3 RT-4 M1-3 RT-4 | 28 AUSTIN 28 AUSTIN 28 AUSTIN 28 WEST GARFIELD PARK 28 AUSTIN 28 WEST GARFIELD PARK 28 AUSTIN 28 WEST GARFIELD PARK 28 AUSTIN 28 NEAR WEST SIDE 28 WEST GARFIELD PARK 28 NEAR WEST SIDE 28 NEAR WEST SIDE 28 NEAR WEST SIDE 28 REAT WEST SIDE 28 EAST GARFIELD PARK | Unverified Unverified Unverified Unverified Verified Unverified Verified Verified Verified Verified Verified Verified Verified Verified Unverified Unverified Unverified Unverified Unverified Unverified Unverified | 4/23/1968 - 8/16/1999 - 2/26/1991 - 10/30/1980 - 7/10/1980 - |
| 16-09-316-006-0000 16-09-418-017-0000 16-10-103-040-0000 16-10-309-001-0000 16-10-319-001-0000 16-10-315-005-0000 17-19-213-037-0000 16-13-313-005-0000 16-13-313-005-0000 16-15-220-018-0000 16-15-220-018-0000 17-17-318-050-0000 17-18-312-067-0000 17-18-311-008-0000 16-13-311-008-0000 16-13-311-008-0000 | 149 N LOTUS AVE 166 N LA CROSSE AVE 4604 W HURON ST 4502 W WASHINGTON BLVD 4658 W LAKE ST 4648 W LAKE ST 4648 W MAYPOLE AVE 1816 W 14TH ST 4040 W JACKSON BLVD 3049 W POLK ST 4052 W CARROLL AVE 4012 W MONROE ST 4311 W GLADYS AVE 1251 W ADAMS ST 1411 W FILLMORE ST 1216 W POLK ST 3133 W MONROE ST | Owned by City | RS-3 RT-4 M1-1 RT-4 PMD 9 PMD 9 PMD 9 PD 30 RT-4 RT-4 RS-3 RT-4 RT-4 RT-4 PD 30 RT-4 | 28 AUSTIN 28 AUSTIN 28 AUSTIN 28 WEST GARFIELD PARK 28 AUSTIN 28 WEST GARFIELD PARK 28 AUSTIN 28 NEST GARFIELD PARK 28 EAST GARFIELD PARK 28 WEST GARFIELD PARK 28 WEST GARFIELD PARK 28 WEST GARFIELD PARK 28 WEST GARFIELD PARK 28 NEAR WEST SIDE 28 NEAR WEST SIDE 28 NEAR WEST SIDE 28 EAST GARFIELD PARK | Unverified Unverified Unverified Unverified Verified Unverified Verified Verified Verified Verified Verified Verified Verified Verified Unverified Unverified Unverified Unverified Unverified Unverified Unverified Unverified Unverified | 4/23/1968 - 8/16/1999 - 2/26/1991 - 10/30/1980 - 7/10/1980 - 8/20/1975 - |
| 16-09-316-006-0000 16-09-418-017-0000 16-10-9418-017-0000 16-10-326-040-0000 16-10-326-040-0000 16-10-315-005-0000 17-19-213-037-0000 16-13-313-005-0000 16-13-313-005-0000 16-13-313-005-0000 16-15-220-018-0000 17-17-113-051-0000 17-17-13-38-050-0000 17-18-312-067-0000 16-13-311-008-0000 16-13-311-008-0000 16-13-311-008-0000 16-13-311-008-0000 16-13-311-008-0000 17-19-213-012-0000 | 149 N LOTUS AVE 166 N LA CROSSE AVE 4604 W HURON ST 4502 W WASHINGTON BLVD 46458 W LAKE ST 4409 W LAKE ST 4648 W MAYPOLE AVE 181 EW 14TH ST 4040 W JACKSON BLVD 3049 W POLK ST 4052 W CARROLL AVE 4012 W MONROE ST 4311 W GLADYS AVE 1251 W ADAMS ST 1411 W FILLIMORE ST 2126 W POLK ST 2841 W LEXINGTON ST 3103 W MONROE ST 1827 W HASTINGS ST | Owned by City | RS-3 RT-4 M1-1 RT-4 PMD 9 PMD 9 M1-2 PD 30 RT-4 RS-3 RT-4 RT-4 RT-4 RT-4 RT-4 RT-4 RT-4 PD 30 RT-4 RT-4 RT-4 | 28 AUSTIN 28 AUSTIN 28 AUSTIN 28 WEST GARFIELD PARK 28 AUSTIN 28 WEST GARFIELD PARK 28 AUSTIN 28 WEST GARFIELD PARK 28 AUSTIN 28 NEAR WEST SIDE 28 WEST GARFIELD PARK 28 NEAR WEST SIDE 28 NEAR WEST SIDE 28 NEAR WEST SIDE 28 REAT WEST SIDE 28 EAST GARFIELD PARK | Unverified Unverified Unverified Unverified Verified Unverified Verified Verified Verified Verified Verified Verified Verified Verified Unverified Unverified Unverified Unverified Unverified Unverified Unverified Unverified Verified Verified | 4/23/1968 - 8/16/1999 - 2/26/1991 - 10/30/1980 - 7/10/1980 - 8/20/1975 |
| 16-09-316-006-0000 16-09-418-017-0000 16-10-9418-017-0000 16-10-326-040-0000 16-10-326-040-0000 16-10-319-001-0000 16-10-315-005-0000 17-19-213-037-0000 16-15-215-031-0000 16-13-313-005-0000 16-15-203-033-0000 16-15-203-033-0000 16-15-200-018-0000 17-17-1328-050-0000 17-17-328-050-0000 17-18-312-067-0000 16-13-311-008-0000 16-13-311-008-0000 16-13-311-008-0000 16-13-311-008-0000 16-13-3107-031-00000 17-19-213-012-00000 16-13-330-025-00000 | 149 N LOTUS AVE 166 N LA CROSSE AVE 4604 W HARON ST 4502 W WASHINGTON BLVD 4645 W LAKE ST 4409 W LAKE ST 4409 W LAKE ST 4409 W LAKE ST 4040 W JACKSON BLVD 3049 W POLK ST 4052 W CARROLL AVE 4012 W MONROE ST 4311 W GLADYS AVE 1251 W ADAMS ST 1411 W FILLMORE ST 1216 W POLK ST 2841 W LEXINGTON ST 3103 W MONROE ST 1827 W HASTINGS ST 1827 W HASTINGS ST 2844 W ROOSEVELT RD | Owned by City | RS-3 RT-4 M1-1 RT-4 PMD 9 PMD 9 PMD 9 PM1-2 PD 30 RT-4 RS-3 RT-4 M1-3 RT-4 PD 30 RT-4 RM-5 PD 50 RT-4 | 28 AUSTIN 28 AUSTIN 28 AUSTIN 28 WEST GARFIELD PARK 28 AUSTIN 28 WEST GARFIELD PARK 28 AUSTIN 28 NEAR WEST SIDE 28 WEST GARFIELD PARK 28 EAST GARFIELD PARK 28 WEST GARFIELD PARK 28 WEST GARFIELD PARK 28 WEST GARFIELD PARK 28 WEST GARFIELD PARK 28 NEAR WEST SIDE 28 NEAR WEST SIDE 28 NEAR WEST SIDE 28 EAST GARFIELD PARK 28 EAST GARFIELD PARK 28 EAST GARFIELD PARK 28 NEAR WEST SIDE 28 NORTH LAWNDALE | Unverified Unverified Unverified Unverified Verified Unverified Verified Verified Verified Verified Verified Verified Verified Verified Unverified Unverified Unverified Unverified Unverified Unverified Unverified Verified Verified Verified | 4/23/1968 - 8/16/1999 - 2/26/1991 - 10/30/1980 - 7/10/1980 - 8/20/1975 - |
| 16-09-316-006-0000 16-09-418-017-0000 16-10-9418-017-0000 16-10-326-040-0000 16-10-326-040-0000 16-10-315-005-0000 17-19-213-037-0000 16-13-313-005-0000 16-13-313-005-0000 16-13-313-005-0000 16-15-220-018-0000 17-17-113-051-0000 17-17-13-38-050-0000 17-18-312-067-0000 16-13-311-008-0000 16-13-311-008-0000 16-13-311-008-0000 16-13-311-008-0000 16-13-311-008-0000 17-19-213-012-0000 | 149 N LOTUS AVE 166 N LA CROSSE AVE 4604 W HURON ST 4502 W WASHINGTON BLVD 46458 W LAKE ST 4409 W LAKE ST 4648 W MAYPOLE AVE 181 EW 14TH ST 4040 W JACKSON BLVD 3049 W POLK ST 4052 W CARROLL AVE 4012 W MONROE ST 4311 W GLADYS AVE 1251 W ADAMS ST 1411 W FILLIMORE ST 2126 W POLK ST 2841 W LEXINGTON ST 3103 W MONROE ST 1827 W HASTINGS ST | Owned by City | RS-3 RT-4 M1-1 RT-4 PMD 9 PMD 9 M1-2 PD 30 RT-4 RS-3 RT-4 RT-4 RT-4 RT-4 RT-4 RT-4 RT-4 PD 30 RT-4 RT-4 RT-4 | 28 AUSTIN 28 AUSTIN 28 AUSTIN 28 WEST GARFIELD PARK 28 AUSTIN 28 WEST GARFIELD PARK 28 AUSTIN 28 WEST GARFIELD PARK 28 AUSTIN 28 NEAR WEST SIDE 28 WEST GARFIELD PARK 28 NEAR WEST SIDE 28 NEAR WEST SIDE 28 NEAR WEST SIDE 28 EAST GARFIELD PARK | Unverified Unverified Unverified Unverified Verified Unverified Verified Verified Verified Verified Verified Verified Verified Verified Unverified Unverified Unverified Unverified Unverified Unverified Unverified Unverified Verified Verified | 4/23/1968 - 8/16/1999 - 2/26/1991 - 10/30/1980 - 7/10/1980 - 8/20/1975 |
| 16-09-316-006-0000 16-09-418-017-0000 16-10-103-040-0000 16-10-326-040-0000 16-10-309-001-0000 16-10-311-008-0000 16-10-315-005-0000 17-19-213-037-0000 16-13-313-005-0000 16-13-313-005-0000 16-15-220-018-0000 17-17-328-050-0000 17-18-312-067-0000 17-18-311-008-0000 17-19-213-012-0000 16-13-310-025-0000 16-13-310-025-0000 16-13-310-025-0000 16-13-310-025-0000 | 149 N LOTUS AVE 166 N LA CROSSE AVE 4604 W HURON ST 4502 W WASHINGTON BLVD 46545 W LAKE ST 4604 W LAKE ST 4604 W LAKE ST 4604 W JACKSON BLVD 3009 W POLK ST 4012 W CARROLL AVE 4012 W MONROE ST 4311 W GLADYS AVE 1251 W ADAMS ST 1411 W FILLMORE ST 1216 W POLK ST 3103 W MONROE ST 1827 W HASTINGS ST 1827 W HASTINGS ST 1824 W WONSPELT RD 225 W HIPPLE ST | Owned by City | RS-3 RT-4 M1-1 RT-4 PMD 9 M1-2 PD 30 RT-4 RT-4 RT-4 RT-4 PD 30 RT-4 PD 30 RT-4 PD 30 RT-4 PD 30 RT-4 | 28 AUSTIN 28 AUSTIN 28 AUSTIN 28 WEST GARFIELD PARK 28 AUSTIN 28 WEST GARFIELD PARK 28 AUSTIN 28 WEST GARFIELD PARK 28 AUSTIN 28 NEAR WEST SIDE 28 WEST GARFIELD PARK 28 WEST GARFIELD PARK 28 WEST GARFIELD PARK 28 WEST GARFIELD PARK 28 NEAR WEST SIDE 28 NEAR WEST SIDE 28 NEAR WEST SIDE 28 EAST GARFIELD PARK 28 EAST GARFIELD PARK 28 EAST GARFIELD PARK 28 EAST GARFIELD PARK 28 NEAR WEST SIDE | Unverified Unverified Unverified Unverified Verified Unverified Verified Verified Verified Verified Verified Verified Verified Verified Unverified Unverified Unverified Unverified Unverified Unverified Unverified Unverified Unverified Verified Verified Verified Verified Verified | 4/23/1968 - 8/16/1999 - 2/26/1991 - 10/30/1980 - 7/10/1980 - 8/20/1975 |
| 16-09-316-006-0000 16-09-418-017-0000 16-10-9418-017-0000 16-10-326-040-0000 16-10-326-040-0000 16-10-309-001-0000 16-10-315-005-0000 17-19-213-037-0000 16-13-313-005-0000 16-13-313-005-0000 16-13-313-005-0000 16-15-220-018-0000 17-17-113-051-0000 17-17-138-050-0000 17-18-312-067-0000 16-13-311-008-0000 16-13-311-008-0000 16-13-311-008-0000 16-13-101-026-0000 16-13-101-026-0000 16-13-101-026-0000 16-13-101-026-0000 | 149 N LOTUS AVE 166 N LA CROSSE AVE 4604 W HURON ST 4502 W WASHINGTON BLVD 46458 W LAKE ST 4648 W MAYPOLE AVE 1816 W 14TH ST 4040 W LAKE ST 4052 W CARROLL AVE 4012 W MONROE ST 4311 W GLADYS AVE 1251 W ADAMS ST 1411 W FILLMORE ST 2126 W POLK ST 2841 W LEXINGTON ST 3103 W MONROE ST 1827 W HASTINGS ST 2844 W W COSSEVELT RD 22 S WHIPPLE ST 3007 W MADISON ST | Owned by City | RS-3 RT-4 M1-1 RT-4 PMD 9 PMD 9 M1-2 PD 30 RT-4 RS-3 RT-4 M1-3 RT-4 M1-3 RT-4 RM-5 PD 30 RT-4 RM-5 RT-4 RM-5 RT-4 RM-5 RT-4 RM-5 RT-4 RM-5 RT-4 RM-5 RT-4 RM-1 RT-4 RM-1 RT-4 RM-1 RT-4 RM-1 RT-4 RM-1 RT-4 RM-1 RT-4 RM-1 RT-4 RM-1 RT-4 RM-1 RT-4 RM-1 RT-4 RM-1 RT-4 RM-1 RT-4 RM-1 RT-4 RT-4 RT-4 RT-4 RT-4 RT-4 RT-4 RT-4 | 28 AUSTIN 28 AUSTIN 28 AUSTIN 28 WEST GARFIELD PARK 28 AUSTIN 28 WEST GARFIELD PARK 28 AUSTIN 28 WEST GARFIELD PARK 28 AUSTIN 28 NEAR WEST SIDE 28 WEST GARFIELD PARK 28 EAST GARFIELD PARK 28 WEST GARFIELD PARK 28 WEST GARFIELD PARK 28 WEST GARFIELD PARK 28 NEAR WEST SIDE 28 NEAR WEST SIDE 28 NEAR WEST SIDE 28 EAST GARFIELD PARK 28 EAST GARFIELD PARK 28 EAST GARFIELD PARK 28 NEAR WEST SIDE 28 NORTH LAWNDALE 28 EAST GARFIELD PARK | Unverified Unverified Unverified Unverified Verified Unverified Verified Verified Verified Verified Verified Verified Verified Verified Unverified Unverified Unverified Unverified Unverified Unverified Verified Verified Unverified Verified Unverified Unverified | 4/23/1968 - 8/16/1999 - 2/26/1991 - 10/30/1980 - 7/10/1980 - 8/20/1975 |
| 16-09-316-006-0000 16-09-418-017-0000 16-10-103-040-0000 16-10-326-040-0000 16-10-309-001-0000 16-10-315-005-0000 16-10-315-005-0000 16-13-313-005-0000 16-13-313-005-0000 16-15-203-033-0000 16-15-203-033-0000 16-15-200-0000 17-17-328-050-0000 17-18-312-067-0000 16-13-3107-0000 17-19-213-012-0000 16-13-101-0000 17-19-213-012-0000 16-13-101-0000 16-13-101-0000 16-13-101-00000 16-13-101-00000 16-13-101-0000000 16-13-101-005-00000 16-13-101-005-00000 | 149 N LOTUS AVE 166 N LA CROSSE AVE 4604 W HURON ST 4502 W WASHINGTON BLVD 4645 W LAKE ST 4648 W MAYPOLE AVE 1816 W 14TH ST 4004 W JACKSON BLVD 3049 W POLK ST 4052 W CARROLL AVE 4012 W MONROE ST 4311 W GLADYS AVE 1251 W ADAMS ST 1411 W FILLMORE ST 1216 W POLK ST 1216 W POLK ST 13103 W MONROE ST 13103 W MONROE ST 1327 W HASTINGS ST 2844 W LEXINGTON ST 3103 W MONROE ST 2844 W ROOSEVELT RD 22 S WHIPPLE ST 3007 W MADISON ST 2843 W HADSINGS NT 2843 W FLOURINGY ST | Owned by City | RS-3 RT-4 M1-1 RT-4 PMD 9 M1-2 PD 30 RT-4 RT-4 RT-4 RT-4 RT-4 PD 30 RT-4 RM-5 PD 30 RT-4 RM-5 RT-4 RM-5 RT-4 RM-5 RT-4 RT-4 RM-5 RT-4 RT-4 RM-5 RT-4 RT-4 RT-4 RT-4 RT-4 RT-4 RT-4 RT-4 | 28 AUSTIN 28 AUSTIN 28 AUSTIN 28 AUSTIN 28 WEST GARFIELD PARK 28 AUSTIN 28 WEST GARFIELD PARK 28 AUSTIN 28 NEAR WEST SIDE 28 WEST GARFIELD PARK 28 EAST GARFIELD PARK 28 WEST GARFIELD PARK 28 WEST GARFIELD PARK 28 WEST GARFIELD PARK 28 NEAR WEST SIDE 28 NEAR WEST SIDE 28 NEAR WEST SIDE 28 NEAR WEST SIDE 28 EAST GARFIELD PARK 28 EAST GARFIELD PARK 28 NEAR WEST SIDE 28 NORTH LAWNDOALE 28 EAST GARFIELD PARK | Unverified Unverified Unverified Unverified Unverified Verified Unverified Verified Verified Verified Verified Verified Verified Unverified | 4/23/1968 - 8/16/1999 - 2/26/1991 - 10/30/1980 - 7/10/1980 - 8/20/1975 |
| 16-09-316-006-0000 16-09-418-017-0000 16-10-103-040-0000 16-10-326-040-0000 16-10-326-040-0000 16-10-319-010-0000 16-10-315-005-0000 17-19-213-037-0000 16-13-313-005-0000 16-13-313-005-0000 16-15-220-018-0000 17-17-113-051-0000 17-17-13-051-0000 17-18-312-067-0000 16-13-311-008-0000 17-19-213-012-0000 16-13-310-026-0000 16-13-310-026-0000 16-13-310-026-0000 16-13-307-007-0000 16-13-307-007-0000 16-13-307-007-0000 16-13-307-007-0000 | 149 N LOTUS AVE 166 N LA CROSSE AVE 4604 W HURON ST 4502 W WASHINGTON BLVD 4658 W LAKE ST 4409 W LAKE ST 4409 W LAKE ST 4409 W JAKE ST 4010 W JACKSON BLVD 3049 W POLK ST 4052 W CARROLL AVE 4012 W MONROE ST 4311 W GLADYS AVE 1251 W ADAMS ST 1411 W FILLMORE ST 1215 W POLK ST 13133 W MONROE ST 1827 W HASTINGS ST 2844 W LEXINGTON ST 3103 W MONROE ST 1827 W HASTINGS ST 2844 W ROOSEVELT RD 22 S WHIPPLE ST 3007 W MADISON ST 2843 W FLOURNOY ST 3426 W MONROE ST | Owned by City | RS-3 RT-4 M1-1 RT-4 PMD 9 M1-2 PD 30 RT-4 RT-4 RT-4 RT-4 PD 30 RT-4 PD 30 RT-4 PD 30 RT-4 PD 30 RT-4 RM-5 PD 30 RT-4 RM-5 RT-4 RM-5 RT-4 RM-5 RT-4 RM-5 RT-4 RM-5 RT-4 RM-5 RT-4 RM-5 RT-4 RM-5 RT-4 RM-5 RT-4 RM-5 RT-4 RM-5 RT-4 RM-5 RT-4 RM-5 RT-4 RM-5 RT-4 RM-5 RT-4 RM-5 RT-4 RM-5 RT-4 RM-5 RT-4 RM-5 RT-4 RM-5 RT-4 RM-5 RT-4 RM-5 RT-4 RM-5 RT-4 RM-5 RT-4 RM-5 RT-4 RM-5 RT-4 RM-5 RT-4 RM-5 RT-4 RM-5 RT-4 RM-5 RT-4 RM-5 RT-4 RM-5 RT-4 RM-5 RT-4 RM-5 RT-4 RM-5 RT-4 RM-5 RT-4 RM-5 RT-4 RM-5 RT-4 RM-5 RT-4 RM-5 RT-4 RM-5 RT-4 RM-5 RT-4 RM-5 RT-4 RM-5 RT-4 RM-5 RT-4 RM-5 RT-4 RM-5 RT-4 RM-5 RT-4 RM-5 RT-4 RM-5 RT-4 RM-5 RT-4 RM-5 RT-4 RM-5 RT-4 RM-5 RT-4 RT-4 RT-4 RT-4 RT-4 RT-4 RT-4 RT-4 | 28 AUSTIN 28 AUSTIN 28 AUSTIN 28 WEST GARFIELD PARK 28 AUSTIN 28 WEST GARFIELD PARK 28 AUSTIN 28 WEST GARFIELD PARK 28 AUSTIN 28 NEAR WEST SIDE 28 WEST GARFIELD PARK 28 WEST GARFIELD PARK 28 WEST GARFIELD PARK 28 WEST GARFIELD PARK 28 NEAR WEST SIDE 28 NEAR WEST SIDE 28 NEAR WEST SIDE 28 EAST GARFIELD PARK 28 EAST GARFIELD PARK 28 NEAR WEST SIDE 28 NEAR WEST SIDE 28 SEAST GARFIELD PARK 28 EAST GARFIELD PARK | Unverified Unverified Unverified Unverified Verified Unverified Verified Verified Verified Verified Verified Verified Verified Verified Unverified Unverified Unverified Unverified Unverified Unverified Unverified Unverified Unverified Verified Verified Verified Verified Unverified Unverified Unverified Unverified Unverified Unverified Unverified Unverified Unverified | 4/23/1968 - 8/16/1999 - 2/26/1991 - 10/30/1980 - 7/10/1980 - 8/20/1975 |
| 16-09-316-006-0000 16-09-418-017-0000 16-10-303-040-0000 16-10-326-040-0000 16-10-399-001-0000 16-10-315-005-0000 17-19-213-037-0000 16-13-313-005-0000 16-13-313-005-0000 16-13-313-005-0000 16-15-220-018-0000 17-17-113-051-0000 17-17-138-050-0000 17-18-312-067-0000 16-13-311-008-0000 16-13-311-008-0000 16-13-311-008-0000 16-13-311-008-0000 16-13-311-008-0000 16-13-311-008-0000 16-13-311-008-0000 16-13-311-008-0000 16-13-311-008-0000 16-13-311-008-0000 16-13-101-008-0000 16-13-101-008-0000 16-13-101-008-0000 16-13-101-008-0000 16-13-101-008-0000 16-13-101-01-00000 16-13-101-01-00000 16-13-101-01-00000 16-13-101-01-00000 16-13-101-01-00000 | 149 N LOTUS AVE 166 N LA CROSSE AVE 4604 W HURON ST 4502 W WASHINGTON BLVD 46458 W LAKE ST 4409 W LAKE ST 4409 W LAKE ST 4648 W MAYPOLE AVE 1816 W 14TH ST 4040 W JACKSON BLVD 3049 W POLK ST 4052 W CARROLL AVE 4012 W MONROE ST 4311 W GLADYS AVE 1251 W ADAMS ST 1411 W FILLIMORE ST 2126 W POLK ST 2841 W LEXINGTON ST 3103 W MONROE ST 1827 W HASTINGS ST 2844 W ROOSEVELT RD 22 S WHIPPLE ST 3007 W MADISON ST 2843 W FLOURNOY ST 3426 W MONROE ST 3430 W MONROE ST | Owned by City | RS-3 RT-4 M1-1 RT-4 PMD 9 M1-2 PD 30 RT-4 RS-3 RT-4 RT-4 PD 30 RT-4 PD 30 RT-4 PD 30 RT-4 RM-5 PD 30 RT-4 RM-5 RM-5 RM-5 RM-5 RM-5 RM-5 RM-5 RM-5 | 28 AUSTIN 28 AUSTIN 28 AUSTIN 28 WEST GARFIELD PARK 28 AUSTIN 28 WEST GARFIELD PARK 28 AUSTIN 28 WEST GARFIELD PARK 28 AUSTIN 28 NEAR WEST SIDE 28 WEST GARFIELD PARK 28 EAST GARFIELD PARK 28 WEST GARFIELD PARK 28 WEST GARFIELD PARK 28 WEST GARFIELD PARK 28 NEAR WEST SIDE 28 NEAR WEST SIDE 28 NEAR WEST SIDE 28 EAST GARFIELD PARK 28 AUST GARFIELD PARK 28 AUST GARFIELD PARK 28 EAST GARFIELD PARK 28 WEST GARFIELD PARK | Unverified Unverified Unverified Unverified Unverified Verified Unverified Verified Verified Verified Verified Verified Verified Verified Unverified Unverified Unverified Unverified Unverified Unverified Unverified Unverified Verified Verified Verified Verified Unverified Unverified Unverified Unverified Unverified Unverified Unverified Unverified | 4/23/1968 - 8/16/1999 - 2/26/1991 - 10/30/1980 - 7/10/1980 - 8/20/1975 |
| 16-09-316-006-0000 16-09-418-017-0000 16-10-103-040-0000 16-10-326-040-0000 16-10-326-040-0000 16-10-399-001-0000 16-10-315-005-0000 17-19-213-037-0000 16-13-313-005-0000 16-13-313-005-0000 16-13-313-005-0000 16-15-220-018-0000 17-17-113-051-0000 17-17-138-050-0000 17-18-312-067-0000 16-13-301-0000 16-13-301-0000 16-13-301-0000 16-13-301-0000 16-13-301-0000 16-13-102-0000 16-13-102-0000 16-13-102-0000 16-13-102-0000 16-13-102-0000 16-13-102-0000 16-13-102-0000 16-13-102-0000 16-13-102-0000 16-13-102-00000 16-13-102-00000 16-13-102-00000 16-13-102-00000 16-13-307-007-00000 16-13-202-014-0000 16-13-202-014-0000 16-13-202-014-0000 16-13-202-014-0000 16-13-302-040-0000 | 149 N LOTUS AVE 166 N LA CROSSE AVE 4604 W HURON ST 4502 W WASHINGTON BLVD 46458 W LAKE ST 4409 W LAKE ST 4409 W LAKE ST 4409 W LAKE ST 4648 W MAYPOLE AVE 1816 W 14TH ST 4040 W JACKSON BLVD 3049 W POLK ST 4052 W CARROLL AVE 4012 W MONNOE ST 4311 W GLADYS AVE 1251 W ADAMS ST 1411 W FILLIMORE ST 2126 W POLK ST 2841 W LEXINGTON ST 3103 W MONNOE ST 1827 W HASTINGS ST 2844 W ROOSEVELT RD 22 S WHIPPLE ST 3007 W MADISON ST 2843 W FLOURNOY ST 3426 W MONNOE ST 34309 W MADISON ST 4316 W VAN BUREN ST 34309 W MADISON ST 4116 W VAN BUREN ST 3356 W ADAMS ST 606 S FRANCISCO AVE | Owned by City | RS-3 RT-4 M1-1 RT-4 PMD 9 M1-2 PD 30 RT-4 RT-4 RT-4 RT-4 PD 30 RT-4 PD 30 RT-4 RM-5 PD 30 RT-4 RM-5 PD 30 RT-4 RM-5 PD 30 RT-4 RM-5 PD 30 RT-4 RM-5 RM-6 RM-6 RM-6 RM-6 RM-6 RM-6 RM-6 RM-6 | 28 AUSTIN 28 AUSTIN 28 AUSTIN 28 WEST GARFIELD PARK 28 AUSTIN 28 WEST GARFIELD PARK 28 AUSTIN 28 WEST GARFIELD PARK 28 AUSTIN 28 NEAR WEST SIDE 28 WEST GARFIELD PARK 28 EAST GARFIELD PARK 28 WEST GARFIELD PARK 28 WEST GARFIELD PARK 28 WEST GARFIELD PARK 28 NEAR WEST SIDE 28 NEAR WEST SIDE 28 NEAR WEST SIDE 28 EAST GARFIELD PARK 28 AUST GARFIELD PARK 28 AUST GARFIELD PARK 28 EAST GARFIELD PARK 28 WEST GARFIELD PARK 28 EAST GARFIELD PARK | Unverified Unverified Unverified Unverified Unverified Verified Unverified Verified Verified Verified Verified Verified Verified Verified Verified Unverified Unverified Unverified Unverified Unverified Unverified Unverified Verified Verified Verified Verified Unverified | 4/23/1968 - 8/16/1999 - 2/26/1991 - 10/30/1980 - 7/10/1980 - 8/20/1975 |
| 16-09-316-006-0000 16-09-418-017-0000 16-10-103-040-0000 16-10-326-040-0000 16-10-326-040-0000 16-10-310-0000 16-10-311-008-0000 16-10-315-005-0000 17-19-213-037-0000 16-13-313-005-0000 16-13-313-005-0000 16-15-220-018-0000 17-17-113-051-0000 17-17-13-051-0000 17-18-312-067-0000 16-13-311-008-0000 17-19-213-012-0000 16-13-310-026-0000 16-13-101-026-0000 16-13-101-026-0000 16-13-101-026-0000 16-13-101-026-0000 16-13-101-026-0000 16-13-101-026-0000 16-13-101-026-0000 16-13-101-026-0000 16-13-101-026-0000 16-13-101-026-0000 16-13-101-026-0000 16-13-101-026-0000 16-13-101-026-0000 16-13-101-026-0000 16-13-200-014-0000 16-13-200-014-0000 16-15-200-014-0000 16-15-200-014-0000 16-15-200-014-0000 16-16-206-033-0000 | 149 N LOTUS AVE 166 N LA CROSSE AVE 4604 W HURON ST 4502 W WASHINGTON BLVD 4658 W LAKE ST 4409 W LAKE ST 4409 W LAKE ST 4409 W LAKE ST 4040 W JACKSON BLVD 3049 W POLK ST 4052 W CARROLL AVE 4012 W MONROE ST 4311 W GLADYS AVE 1251 W ADAMS ST 1411 W FILLMORE ST 2126 W POLK ST 2841 W LEXINGTON ST 3103 W MONROE ST 1827 W HASTINGS ST 2844 W ROOSEVELT RD 22 S WHIPPLE ST 3007 W MADISON ST 24326 W MONROE ST 4309 W MADISON ST 4326 W MONROE ST 4329 W MADISON ST 4326 W MONROE ST 4330 W MONROE ST 4330 W MONROE ST 4310 W MONROE ST 4310 W MONROE ST 4329 W MONROE ST 4330 W MONROE ST 4330 W MONROE ST 4330 W MONROE ST 4300 W MADISON ST 4316 W VAN BUREN ST 3356 W ADAMS ST | Owned by City | RS-3 RT-4 M1-1 RT-4 PMD 9 M1-2 PD 30 RT-4 RT-4 RT-4 PD 30 RT-4 PD 30 RT-4 PD 30 RT-4 PD 30 RT-4 RM-5 PD 30 RT-4 RM-5 RT-4 RM-5 RT-4 RM-5 RT-4 RM-5 RT-4 RM-5 RT-4 RM-5 RT-4 RM-5 RT-4 RM-5 RT-4 RM-5 RT-4 RM-5 RT-4 RM-5 RT-4 RM-5 RT-4 RM-5 RT-4 RM-5 RT-4 RM-5 RT-4 RM-5 RT-4 RM-5 RT-4 RM-5 RT-4 RM-5 RT-4 RM-5 RT-4 RM-5 RT-4 RM-5 RT-4 RM-5 RT-4 RM-5 RT-4 RM-5 RT-4 RM-5 RT-4 RM-5 RT-4 RM-5 RT-4 RM-5 RT-4 RM-5 RT-4 RM-5 RT-4 RM-5 RT-4 RM-5 RT-4 RM-5 RT-4 RM-5 RT-4 RM-5 RT-4 RM-5 RT-4 RM-5 RT-4 RM-5 RT-4 RM-5 RT-4 RM-5 RT-4 RM-5 RT-4 RM-5 RT-4 RM-5 RT-4 RM-5 RT-4 RM-5 RT-4 RM-5 RT-4 RM-5 RT-4 RM-5 RT-4 RM-5 RT-4 RM-5 RT-4 RM-5 RT-4 RM-5 RT-4 RM-5 RT-4 RM-5 RT-4 RM-5 RT-4 RM-5 RT-4 RM-5 RT-4 RM-5 RT-4 RM-5 RT-4 RM-5 RT-4 RM-5 RT-4 RM-5 RT-4 RM-5 RT-4 RM-5 RT-4 RM-5 RT-4 RM-5 RT-4 RM-5 RT-4 RM-5 RT-4 RT-4 RT-4 RT-4 RT-4 RT-4 RT-4 RT-4 | 28 AUSTIN 28 AUSTIN 28 AUSTIN 28 WEST GARFIELD PARK 28 AUSTIN 28 WEST GARFIELD PARK 28 AUSTIN 28 WEST GARFIELD PARK 28 AUSTIN 28 NEAR WEST SIDE 28 WEST GARFIELD PARK 28 NEAR WEST SIDE 28 NEAR WEST SIDE 28 NEAR WEST SIDE 28 EAST GARFIELD PARK 28 EAST GARFIELD PARK 28 NEAR WEST SIDE 28 SAST GARFIELD PARK 28 AUST GARFIELD PARK 28 EAST GARFIELD PARK 28 WEST GARFIELD PARK | Unverified Unverified Unverified Unverified Unverified Verified Unverified Unverified Unverified Unverified Unverified Unverified Unverified Verified Verified Verified Unverified | 4/23/1968 - 8/16/1999 - 2/26/1991 - 10/30/1980 - 7/10/1980 - 8/20/1975 |
| 16-09-316-006-0000 16-09-418-017-0000 16-10-103-040-0000 16-10-326-040-0000 16-10-326-040-0000 16-10-315-005-0000 17-19-213-037-0000 16-13-313-005-0000 16-13-313-005-0000 16-15-220-018-0000 17-17-113-051-0000 17-17-13-051-0000 17-18-312-067-0000 16-13-311-008-0000 17-19-213-012-0000 16-13-311-008-0000 16-13-311-008-0000 16-13-310-0000 16-13-307-007-0000 16-13-307-007-0000 16-13-307-007-0000 16-15-220-018-0000 16-13-307-007-0000 16-13-307-007-0000 16-13-307-007-0000 16-13-307-007-0000 16-13-307-007-0000 16-13-307-007-0000 16-13-307-007-0000 16-13-307-007-0000 16-13-307-007-0000 16-13-307-007-0000 16-13-307-007-0000 16-13-307-007-0000 16-13-307-007-0000 16-13-307-007-0000 16-13-307-007-0000 16-13-307-007-0000 16-13-307-007-0000 16-13-307-007-0000 16-13-307-007-0000 16-13-307-00000 16-13-301-00000 16-13-331-010-00000 16-13-331-010-00000 | 149 N LOTUS AVE 166 N LA CROSSE AVE 4604 W HURON ST 4502 W WASHINGTON BLVD 46458 W LAKE ST 4409 W LAKE ST 4409 W LAKE ST 4409 W JACKSON BLVD 3049 W POLK ST 4012 W CARROLL AVE 4012 W MONNOE ST 4311 W GLADYS AVE 1251 W ADAMS ST 1411 W FILLMORE ST 1216 W POLK ST 1827 W HASTINGS ST 2841 W LEXINGTON ST 3103 W MONROE ST 1827 W HASTINGS ST 2844 W ROOSEVELT RD 22 S WHIPPLE ST 3007 W MADISON ST 2843 W FLOURNOY ST 3426 W MONROE ST 4399 W MADISON ST 4316 W YAN BUREN ST 3356 W ADAMS ST 606 5 FRANCISCO AVE 1115 S MOZART ST 1127 S MOZART ST | Owned by City | RS-3 RT-4 M1-1 RT-4 PMD 9 M1-2 PD 30 RT-4 RT-4 RT-4 PD 30 RT-4 PD 30 RT-4 PD 30 RT-4 PD 30 RT-4 RM-5 PD 30 RT-4 RM-5 PD 30 RT-4 RM-5 PD 30 RT-4 RM-5 RT-4 RM-5 RT-4 RM-5 RT-4 RM-5 RT-4 RM-5 RT-4 RM-5 RT-4 RM-5 RT-4 RM-5 RT-4 RM-5 RT-4 RM-5 RT-4 RM-5 RT-4 RM-5 RT-4 RM-5 RT-4 RM-5 RT-4 RM-5 RT-4 RM-5 RT-4 RM-5 RT-4 RM-5 RT-4 RM-5 RT-4 RM-5 RT-4 RM-5 RT-4 RM-5 RT-4 RM-5 RT-4 RM-5 RT-4 RM-5 RT-4 RM-5 RT-4 RM-5 RT-4 RM-5 RT-4 RM-5 RT-4 RM-5 RT-4 RM-5 RT-4 RM-5 RT-4 RM-5 RT-4 RM-5 RT-4 RM-5 RT-4 RM-5 RT-4 RM-5 RT-4 RM-5 RT-4 RM-5 RT-4 RM-5 RT-4 RM-5 RT-4 RM-5 RT-4 RM-5 RT-4 RM-5 RT-4 RM-5 RT-4 RM-5 RT-4 RM-5 RT-4 RM-5 RT-4 RM-5 RT-4 RM-5 RT-4 RM-5 RT-4 RM-5 RT-4 RM-5 RT-4 RM-5 RT-4 RM-5 RT-4 RM-5 RT-4 RM-5 RT-4 RM-5 RT-4 RM-5 RT-4 RM-5 RT-4 RM-5 RT-4 RM-5 RT-4 RM-5 RT-4 RM-5 RT-4 RM-5 RT-4 RT-4 RT-4 RT-4 RT-4 RT-4 RT-5 RT-4 RT-4 RT-5 RT-4 RT-5 RT-5 RT-5 RT-5 RT-5 RT-6 RT-6 RT-6 RT-6 RT-6 RT-6 RT-6 RT-6 | 28 AUSTIN 28 AUSTIN 28 AUSTIN 28 WEST GARFIELD PARK 28 AUSTIN 28 WEST GARFIELD PARK 28 AUSTIN 28 WEST GARFIELD PARK 28 AUSTIN 28 NEAR WEST SIDE 28 WEST GARFIELD PARK 28 WEST GARFIELD PARK 28 WEST GARFIELD PARK 28 WEST GARFIELD PARK 28 NEAR WEST SIDE 28 NEAR WEST SIDE 28 NEAR WEST SIDE 28 SAT GARFIELD PARK 28 AUST GARFIELD PARK 28 AUST GARFIELD PARK 28 AUST GARFIELD PARK 28 AUST GARFIELD PARK 28 EAST GARFIELD PARK 2 | Unverified Unverified Unverified Unverified Unverified Verified Unverified Unverified Unverified Unverified Unverified Unverified Unverified Verified Verified Unverified | 4/23/1968 - 8/16/1999 - 2/26/1991 - 10/30/1980 - 7/10/1980 - 8/20/1975 |
| 16-09-316-006-0000 16-09-418-017-0000 16-10-103-040-0000 16-10-326-040-0000 16-10-309-001-0000 16-10-311-008-0000 16-10-315-005-0000 16-13-313-005-0000 16-13-313-005-0000 16-15-220-018-0000 16-15-220-018-0000 17-17-328-050-0000 17-17-328-050-0000 17-18-312-067-0000 16-13-107-0000 16-13-107-0000 16-13-107-0000 16-13-107-0000 16-13-107-0000 16-13-107-0000 16-13-107-0000 16-13-107-0000 16-13-107-0000 16-13-107-0000 16-13-107-0000 16-13-107-0000 16-13-107-0000 16-13-107-0000 16-13-107-0000 16-13-107-0000 16-13-107-0000 16-13-107-0000 16-13-107-0000 16-13-107-0000 16-13-107-0000 16-13-107-0000 16-13-107-0000 16-13-107-0000 16-13-107-0000 16-13-107-0000 16-13-107-0000 16-13-107-0000 16-13-107-0000 16-13-107-0000 16-13-107-0000 16-13-331-005-0000 | 149 N LOTUS AVE 166 N LA CROSSE AVE 4604 W HURON ST 4502 W WASHINGTON BLVD 4645 W LAKE ST 4648 W LAKE ST 4648 W MAYPOLE AVE 1816 W 14TH ST 4000 W JACKSON BLVD 3049 W POLK ST 4052 W CARROLL AVE 4012 W MONROE ST 4311 W GLADYS AVE 1251 W ADAMS ST 1411 W FILLMORE ST 1216 W POLK ST 13103 W MONROE ST 1827 W HASTINGS ST 2844 W LEXINGTON ST 3103 W MONROE ST 1827 W HASTINGS ST 2844 W ROOSEVELT RD 22 S WHIPPLE ST 3007 W MADISON ST 3426 W MONROE ST 4319 W MADISON ST 4326 W MONROE ST 4319 W MADISON ST 4326 W MONROE ST 4319 W MADISON ST 4319 W MADISON ST 4316 W MONROE ST 4319 W MADISON ST 4316 W MONROE ST 4319 W MADISON ST 4316 W MADISON ST 4316 W ADAMS ST 606 S FRANCISCO AVE 1115 S MOZART ST | Owned by City | RS-3 RT-4 M1-1 RT-4 PMD 9 M1-2 PD 30 RT-4 RT-4 RT-4 RT-4 RT-3 RT-4 RT-4 RT-3 RT-4 RM-5 RT-4 RT-4 RT-4 RT-4 RT-4 RT-4 RT-4 RT-4 | 28 AUSTIN 28 AUSTIN 28 AUSTIN 28 WEST GARFIELD PARK 28 AUSTIN 28 WEST GARFIELD PARK 28 AUSTIN 28 WEST GARFIELD PARK 28 AUSTIN 28 NEAR WEST SIDE 28 WEST GARFIELD PARK 28 EAST GARFIELD PARK 28 WEST GARFIELD PARK 28 WEST GARFIELD PARK 28 WEST GARFIELD PARK 28 NEAR WEST SIDE 28 EAST GARFIELD PARK 28 WEST GARFIELD PARK 28 MEST GARFIELD PARK 28 EAST GARFIELD PARK 28 MEST GARFIELD PARK 28 NORTH LAWNDALE 28 NORTH LAWNDALE 28 NORTH LAWNDALE 28 EAST GARFIELD PARK | Unverified Unverified Unverified Unverified Unverified Unverified Unverified Unverified Verified Verified Verified Verified Verified Verified Unverified Unverified Unverified Unverified Unverified Unverified Unverified Unverified Verified Verified Unverified | 4/23/1968 - 8/16/1999 - 2/26/1991 - 10/30/1980 - 7/10/1980 - 8/20/1975 |
| 16-09-316-006-0000 16-09-418-017-0000 16-10-103-040-0000 16-10-326-040-0000 16-10-309-001-00000 16-10-315-005-00000 17-19-213-037-00000 16-13-313-005-0000 16-13-313-005-0000 16-15-220-018-0000 17-17-213-037-00000 16-15-220-018-0000 17-17-328-050-0000 17-18-312-067-00000 16-13-101-00000 17-19-213-012-00000 16-13-101-005-00000 16-13-101-005-00000 16-13-101-005-00000 16-13-101-005-00000 16-13-101-005-00000 16-13-101-005-00000 16-13-101-005-00000 16-13-101-005-00000 16-13-101-005-00000 16-13-101-005-00000 16-13-101-005-00000 16-13-101-005-00000 16-13-101-005-00000 16-13-101-005-00000 16-13-101-005-00000 16-13-101-005-00000 16-13-101-005-00000 16-13-101-005-00000 16-13-101-005-00000 16-13-101-005-00000 16-13-101-005-00000 16-13-101-005-00000 16-13-101-005-00000 16-13-101-000000 16-13-101-000000 16-13-101-000000 16-13-311-010-00000 16-13-311-010-00000 16-13-311-010-00000 16-13-101-00000000 16-13-101-000000000000000000000000000000 | 149 N LOTUS AVE 166 N LA CROSSE AVE 4604 W HURON ST 4502 W WASHINGTON BLVD 4645 W LAKE ST 4648 W LAKE ST 4648 W MAYPOLE AVE 1816 W 14TH ST 4052 W CARROLL AVE 4012 W MONROE ST 4311 W GLADYS AVE 1251 W ADAMS ST 1411 W FILLMORE ST 1216 W POLK ST 13133 W MONROE ST 1827 W HASTINGS ST 2844 W LEXINGTON ST 3030 W MONROE ST 1827 W HASTINGS ST 2844 W ROOSEVELT RD 22 S WHIPPLE ST 3007 W MADISON ST 3426 W MONROE ST 4319 W MADISON ST 4310 W MADISON ST 4310 W MADISON ST 4310 W MADISON ST 43116 W JAN BUREN ST 3356 W ADAMS ST 1127 S MOZART ST | Owned by City | RS-3 RT-4 M1-1 RT-4 PMD 9 M1-2 PD 30 RT-4 RT-4 RT-4 RT-4 PD 30 RT-4 PD 30 RT-4 RM-5 PD 30 RT-4 RM-5 PD 30 RT-4 RM-5 RT-4 RM-5 RT-4 RM-5 RT-4 RM-5 RT-4 RM-5 RT-4 RM-5 RT-4 RM-5 RT-4 RM-5 RT-4 RM-5 RT-4 RM-5 RT-4 RM-5 RT-4 RM-5 RT-4 RM-5 RT-4 RM-5 RT-4 RM-5 RT-4 RM-5 RT-4 RT-4 RM-5 RT-4 RT-4 RM-5 RT-4 RT-4 RM-5 RT-4 RM-5 RT-4 RT-4 RM-5 RT-4 RT-4 RM-5 RT-4 RT-4 RT-4 RT-4 RT-4 RT-4 RT-4 RT-4 | 28 AUSTIN 28 AUSTIN 28 AUSTIN 28 AUSTIN 28 WEST GARFIELD PARK 28 AUSTIN 28 WEST GARFIELD PARK 28 AUSTIN 28 NEST GARFIELD PARK 28 EAST GARFIELD PARK 28 EAST GARFIELD PARK 28 WEST GARFIELD PARK 28 WEST GARFIELD PARK 28 WEST GARFIELD PARK 28 WEST GARFIELD PARK 28 MEST GARFIELD PARK 28 NEAR WEST SIDE 28 NEAR WEST GARFIELD PARK 28 EAST GARFIELD PARK 28 WEST GARFIELD PARK 28 EAST GARFIELD PARK 28 EAST GARFIELD PARK 28 NORTH LAWNDALE 28 NORTH LAWNDALE 28 NORTH LAWNDALE 28 NORTH LAWNDALE 28 EAST GARFIELD PARK | Unverified Unverified Unverified Unverified Unverified Verified Unverified | 4/23/1968 - 8/16/1999 - 2/26/1991 - 10/30/1980 - 7/10/1980 - 8/20/1975 |
| 16-09-316-006-0000 16-09-418-017-0000 16-10-103-040-0000 16-10-326-040-0000 16-10-326-040-0000 16-10-315-005-0000 17-19-213-037-0000 16-13-313-005-0000 16-13-313-005-0000 16-15-220-018-0000 17-17-113-051-0000 17-17-113-051-0000 17-17-1328-050-0000 17-18-312-067-0000 16-13-311-008-0000 17-19-213-012-0000 16-13-311-008-0000 16-13-310-0000 16-13-307-007-0000 16-13-307-007-0000 16-13-307-007-0000 16-13-307-007-0000 16-13-307-007-0000 16-13-307-007-0000 16-13-307-007-0000 16-13-307-007-0000 16-13-307-007-0000 16-13-307-007-0000 16-13-307-007-0000 16-13-307-007-0000 16-13-307-007-0000 16-13-307-007-0000 16-13-307-007-0000 16-13-307-007-0000 16-13-307-007-0000 16-13-307-007-0000 16-13-307-007-0000 16-13-307-007-0000 16-13-307-007-0000 16-13-307-0000 16-13-301-00000 16-13-301-00000 16-13-31-000000 16-13-11-010-0000 16-13-11-11-11-10-0000 | 149 N LOTUS AVE 166 N LA CROSSE AVE 4604 W HURON ST 4502 W WASHINGTON BLVD 46458 W LAKE ST 4409 W LAKE ST 4409 W LAKE ST 4409 W JAKE ST 4409 W JACKSON BLVD 3049 W POLK ST 4012 W MONNOE ST 4311 W GLADYS AVE 1251 W ADAMS ST 1411 W FILLMORE ST 1216 W POLK ST 18281 W LEXINGTON ST 1303 W MONROE ST 1827 W HASTINGS ST 2844 W LEXINGTON ST 1303 W MONROE ST 1827 W HASTINGS ST 2844 W ROOSEVELT RD 22 S WHIPPLE ST 3007 W MADISON ST 2843 W FLOURNOY ST 4326 W MONROE ST 4399 W MADISON ST 4305 W FLOURNOY ST 4306 S FRANCISCO AVE 1115 S MOZART ST 1117 S MOZART ST 1212 S W FLOURNOY ST 1112 S MOZART ST 1219 W FLOURNOY ST 1112 S MOZART ST 1219 W FLOURNOY ST 1211 S MOZART ST 1219 W FLOURNOY ST 1211 S MOZART ST 1211 S MOZART ST 1213 W MADAMS ST 13103 W HIFTH AVE | Owned by City | RS-3 RT-4 M1-1 RT-4 PMD 9 M1-2 PD 30 RT-4 RT-4 RT-4 PD 30 RT-4 PD 30 RT-4 PD 30 RT-4 PD 30 RT-4 RM-5 PD 30 RT-4 RM-5 PD 30 RT-4 RM-5 PD 30 RT-4 RM-5 RT-4 RM-5 RT-4 RM-5 RT-4 RM-5 RT-4 RM-5 RT-4 RM-5 RT-4 RM-5 RT-4 RM-5 RT-4 RM-5 RT-4 RM-5 RT-4 RM-5 RT-4 RM-5 RT-4 RM-5 RT-4 RM-5 RT-4 RM-5 RT-4 RM-5 RT-4 RM-5 RT-4 RM-5 RT-4 RM-5 RT-4 RM-5 RT-4 RM-5 RT-4 RM-5 RT-4 RM-5 RT-4 RM-5 RT-4 RM-5 RT-4 RM-5 RT-4 RM-5 RT-4 RM-5 RT-4 RM-5 RT-4 RM-5 RT-4 RM-5 RT-4 RM-5 RT-4 RM-5 RT-4 RM-5 RT-4 RM-5 RT-4 RM-5 RT-4 RM-5 RT-4 RM-5 RT-4 RM-5 RT-4 RM-5 RT-4 RM-5 RT-4 RM-5 RT-4 RM-5 RT-4 RM-5 RT-4 RM-5 RT-4 RM-5 RT-4 RM-5 RT-4 RM-5 RT-4 RM-5 RT-4 RM-5 RT-4 RM-5 RT-4 RM-5 RT-4 RM-5 RT-4 RM-5 RT-4 RM-5 RT-4 RM-5 RT-4 RM-5 RT-4 RM-5 RT-4 RT-4 RT-5 RT-4 RT-5 RT-4 RT-5 RT-4 RT-5 RT-4 RT-5 RT-6 RT-6 RT-6 RT-6 RT-6 RT-6 RT-6 RT-6 | 28 AUSTIN 28 AUSTIN 28 AUSTIN 28 WEST GARFIELD PARK 28 AUSTIN 28 WEST GARFIELD PARK 28 AUSTIN 28 WEST GARFIELD PARK 28 AUSTIN 28 NEAR WEST SIDE 28 WEST GARFIELD PARK 28 NEAR WEST SIDE 28 NEAR WEST SIDE 28 NEAR WEST SIDE 28 SAST GARFIELD PARK 28 EAST GARFIELD PARK 28 AUST GARFIELD PARK 28 AUST GARFIELD PARK 28 EAST GARFIELD PARK 28 WEST GARFIELD PARK 28 WEST GARFIELD PARK 28 WEST GARFIELD PARK 28 WEST GARFIELD PARK 28 EAST GARFIELD PARK 28 NORTH LAWNDALE 28 EAST GARFIELD PARK 28 WEST GARFIELD PARK 28 WEST GARFIELD PARK 28 EAST GARFIELD PARK | Unverified Unverified Unverified Unverified Unverified Unverified Unverified Verified Verified Verified Verified Verified Verified Verified Verified Unverified | 4/23/1968 - 8/16/1999 - 2/26/1991 - 10/30/1980 - 7/10/1980 - 8/20/1975 |
| 16-09-316-006-0000 16-09-418-017-0000 16-10-103-040-0000 16-10-326-040-0000 16-10-309-001-00000 16-10-315-005-0000 16-10-315-005-0000 16-13-313-005-0000 16-13-313-005-0000 16-15-203-013-0000 16-15-203-013-0000 16-15-203-013-0000 17-17-113-05-0000 17-17-13-05-0000 17-17-13-10-0000 17-17-13-10-0000 17-19-213-012-0000 16-13-310-0000 16-13-310-0000 16-13-307-0000 16-13-30000 16-13-30000 16-13-30000 16-13-30000 16-13-30000 16-13-30000 16-13-300000 16-13-30000 16-13-30000 16-13-30000 16-13-30000 16-13-30000 16-13-301-00000 16-13-31-00000 16-13-31-00000 16-13-31-00000 16-13-31-00000 16-13-31-00000 16-13-31-00000 16-13-31-00000 16-13-31-00000 16-13-31-00000 16-13-31-00000 16-13-31-00000 16-13-31-00000 16-13-31-00000 16-13-31-00000 16-13-31-00000 16-13-31-00000 | 149 N LOTUS AVE 166 N LA CROSSE AVE 4604 W HURON ST 4502 W WASHINGTON BLVD 4645 W LAKE ST 4648 W MAYPOLE AVE 1816 W 14TH ST 4009 W JACKSON BLVD 3049 W POLK ST 4052 W CARROLL AVE 4012 W MONROE ST 4311 W GLADYS AVE 1251 W ADAMS ST 1411 W FILLMORE ST 1216 W POLK ST 2126 W POLK ST 225 W HORNOR ST 3103 W MONROE ST 3103 W MONROE ST 2841 W LEXINGTON ST 3103 W MONROE ST 2842 W HASTINGS ST 2844 W ROOSEVELT RD 22 SWHIPPLE ST 3007 W MADAISON ST 3426 W MONROE ST 4346 W MONROE ST 4369 W MONROE ST 4369 W MADAISON ST 416 W VAN BUREN ST 3356 W ADAMS ST 1127 S MOZART ST 1127 S MOZART ST 1127 S MOZART ST 4123 W ADAMS ST 4123 W ADAMS ST 4123 W ADAMS ST 41303 W FIFTH AVE 3855 W VAN BUREN ST | Owned by City | RS-3 RT-4 M1-1 RT-4 PMD 9 M1-2 PD 30 RT-4 RT-4 RT-4 RT-4 RT-4 RM-5 PD 30 RT-4 RM-5 RT-4 RT-4 RT-4 RT-4 RT-4 RT-4 RT-4 RT-4 | 28 AUSTIN 28 AUSTIN 28 AUSTIN 28 AUSTIN 28 WEST GARFIELD PARK 28 AUSTIN 28 WEST GARFIELD PARK 28 AUSTIN 28 NEAR WEST GARFIELD PARK 28 EAST GARFIELD PARK 28 WEST GARFIELD PARK 28 NEAR WEST SIDE 28 NORTH LAWNDALE 28 EAST GARFIELD PARK 28 WEST GARFIELD PARK 28 WEST GARFIELD PARK 28 WEST GARFIELD PARK 28 WEST GARFIELD PARK 28 MEST GARFIELD PARK 28 EAST GARFIELD PARK 28 MEST GARFIELD PARK 28 MEST GARFIELD PARK 28 NORTH LAWNDALE 28 EAST GARFIELD PARK 28 WEST GARFIELD PARK | Unverified Unverified Unverified Unverified Unverified Verified Verified Verified Verified Verified Verified Verified Verified Verified Unverified | 4/23/1968 - 8/16/1999 - 2/26/1991 - 10/30/1980 - 7/10/1980 - 8/20/1975 |
| 16-09-316-006-0000 16-09-418-017-0000 16-10-103-040-0000 16-10-326-040-0000 16-10-309-001-00000 16-10-311-008-0000 16-10-315-005-0000 17-19-213-037-0000 16-13-313-005-0000 16-13-313-005-0000 16-15-220-018-0000 17-17-313-051-0000 17-17-313-051-0000 17-17-313-051-0000 17-17-313-051-0000 17-18-312-067-0000 16-13-107-031-0000 17-19-213-012-0000 16-13-101-026-0000 16-13-101-026-0000 16-13-101-026-0000 16-13-101-026-0000 16-13-331-005-0000 16-13-331-005-0000 16-13-331-005-0000 16-13-331-005-0000 16-13-331-005-0000 16-13-331-005-0000 16-13-331-005-0000 16-13-331-005-0000 16-13-331-005-0000 16-13-331-005-0000 16-13-311-005-0000 16-13-311-005-0000 16-13-311-005-0000 16-13-311-005-0000 16-13-311-005-0000 16-13-311-005-0000 16-13-311-005-0000 16-13-311-005-0000 16-13-311-005-0000 16-13-311-005-0000 16-13-311-005-0000 16-13-311-00000 16-14-113-001-00000 16-14-113-001-00000 16-14-113-001-00000 | 149 N LOTUS AVE 166 N LA CROSSE AVE 4604 W HURON ST 4502 W WASHINGTON BLVD 4645 W LAKE ST 4648 W LAKE ST 4648 W MAYPOLE AVE 1816 W 14TH ST 4050 W JACKSON BLVD 3049 W POLK ST 4051 W ADAMS ST 4011 W GLADYS AVE 1251 W ADAMS ST 1411 W FILLMORE ST 1216 W POLK ST 1225 W HOSTINGS ST 2841 W LEXINGTON ST 3103 W MONROE ST 1827 W HASTINGS ST 2844 W ROOSEVELT RD 22 S WHIPPLE ST 3007 W MADISON ST 4369 W MADISON ST 4369 W MADISON ST 4379 W FLOURNOY ST 4379 W MADISON ST 4379 W ADAMS ST 4779 W FLOURNOY ST 4779 W ADAMS ST | Owned by City | RS-3 RT-4 PMID 9 MI-2 PD 30 RT-4 RT-4 RT-4 RT-4 PD 30 RT-4 PD 30 RT-4 PD 30 RT-4 PD 30 RT-4 RM-5 PD 30 RT-4 RM-5 RT-4 RM-5 RT-4 RM-5 RT-4 RM-5 RT-4 RM-5 RT-4 RM-5 RT-4 RM-5 RT-4 RM-5 RT-4 RM-5 RT-4 RM-5 RT-4 RM-5 RT-4 RM-5 RT-4 RM-5 RT-4 RM-5 RT-4 RM-5 RT-4 RM-5 RT-4 RM-5 RT-4 RM-5 RT-4 RM-5 RT-4 RM-5 RT-4 RM-5 RT-4 RM-5 RT-4 RM-5 RT-4 RM-5 RT-4 RM-5 RT-4 RM-5 RT-4 RM-5 RT-4 RM-5 RT-4 RM-5 RT-4 RM-5 RT-4 RM-5 RT-4 RM-5 RT-4 RM-5 RT-4 RM-5 RT-4 RM-5 RT-4 RM-5 RT-4 RM-5 RT-4 RM-5 RT-4 RM-5 RT-4 RM-5 RT-4 RM-5 RT-4 RM-5 RT-4 RT-4 RT-4 RT-4 RT-4 RT-4 RT-4 RT-4 | 28 AUSTIN 28 AUSTIN 28 AUSTIN 28 AUSTIN 28 WEST GARFIELD PARK 28 AUSTIN 28 WEST GARFIELD PARK 28 AUSTIN 28 WEST GARFIELD PARK 28 EAST GARFIELD PARK 28 EAST GARFIELD PARK 28 WEST GARFIELD PARK 28 WEST GARFIELD PARK 28 WEST GARFIELD PARK 28 WEST GARFIELD PARK 28 MEST GARFIELD PARK 28 EAST GARFIELD PARK 28 WEST GARFIELD PARK 28 WEST GARFIELD PARK 28 EAST GARFIELD PARK | Unverified Unverified Unverified Unverified Unverified Verified Unverified | 4/23/1968 - 8/16/1999 - 2/26/1991 - 10/30/1980 - 7/10/1980 - 8/20/1975 |
| 16-09-316-006-0000 16-09-418-017-0000 16-10-030-400-0000 16-10-326-400-0000 16-10-326-400-0000 16-10-315-005-0000 17-19-213-037-0000 16-13-313-005-0000 16-13-313-005-0000 16-13-313-005-0000 16-15-220-018-0000 17-17-113-051-0000 17-17-113-051-0000 17-17-113-051-0000 17-18-312-067-0000 16-13-311-008-0000 16-13-311-008-0000 16-13-310-0000 16-13-310-0000 16-13-307-007-0000 16-13-307-007-0000 16-13-307-007-0000 16-13-307-007-0000 16-13-307-007-0000 16-13-307-007-0000 16-13-307-007-0000 16-13-307-007-0000 16-13-307-007-0000 16-13-301-0000 16-13-301-00000 16-13-301-00000 16-13-301-00000 16-13-301-00000 16-13-301-00000 16-13-301-00000 16-13-301-00000 16-13-301-00000 16-13-301-00000 16-13-301-00000 16-13-1000000 16-13-1000000 16-13-1000000 16-13-113-010-00000 16-13-113-010-00000 16-14-113-001-00000 16-14-113-001-00000 16-14-200-008-00000 16-14-200-008-00000 16-14-200-008-00000 | 149 N LOTUS AVE 166 N LA CROSSE AVE 4604 W HURON ST 4502 W WASHINGTON BLVD 46458 W LAKE ST 4409 W LAKE ST 4409 W LAKE ST 4409 W JAKE ST 4648 W MAYPOLE AVE 1816 W 14TH ST 4012 W MONNOE ST 4012 W MONNOE ST 4311 W GLADYS AVE 1251 W ADAMS ST 1111 W FILLMORE ST 1126 W POLK ST 1827 W HASTINGS ST 2841 W LEXINGTON ST 3103 W MONROE ST 1827 W HASTINGS ST 2844 W ROOSEVELT RD 22 S WHIPPLE ST 3007 W MADISON ST 2843 W FLOURNOY ST 4316 W VAN BUREN ST 3356 W ADAMS ST 606 S FRANCISCO AVE 1115 S MOZART ST 11127 S MOZART ST 11127 S MOZART ST 1121 S MOZART ST 1123 SW ADAMS ST 3103 W HOURNOY ST 4116 W VAN BUREN ST 3356 W ADAMS ST 1127 S MOZART ST 1127 S MOZART ST 1121 S MOZART ST 1123 S MOZART ST 1133 W MADISON ST 3353 W MADISON ST 3353 W MADISON ST | Owned by City | RS-3 RT-4 M1-1 RT-4 PMD 9 M1-2 PD 30 RT-4 RT-4 RT-4 RT-4 PD 30 RT-4 RT-4 PD 30 RT-4 PD 30 RT-4 RM-5 PD 30 C1-3 RT-4 RM-5 RT-4 RM-5 RT-4 RM-5 RT-4 RM-5 RT-4 RM-5 RT-4 RM-5 RT-4 RT-4 RT-4 RT-4 RT-4 RT-4 RT-4 RT-4 | 28 AUSTIN 28 AUSTIN 28 AUSTIN 28 WEST GARFIELD PARK 28 AUSTIN 28 WEST GARFIELD PARK 28 AUSTIN 28 WEST GARFIELD PARK 28 AUSTIN 28 NEAR WEST SIDE 28 WEST GARFIELD PARK 28 NEAR WEST SIDE 28 SAST GARFIELD PARK 28 AUST GARFIELD PARK 28 AUST GARFIELD PARK 28 EAST GARFIELD PARK 28 EAST GARFIELD PARK 28 EAST GARFIELD PARK 28 EAST GARFIELD PARK 28 WEST GARFIELD PARK 28 EAST GARFIELD PARK 28 WEST GARFIELD PARK 28 EAST GARFIELD PARK 28 WEST GARFIELD PARK 28 WEST GARFIELD PARK 28 WEST GARFIELD PARK 28 EAST GARFIELD PARK | Unverified Unverified Unverified Unverified Unverified Unverified Unverified Verified Verified Verified Verified Verified Verified Verified Verified Unverified | 4/23/1968 - 8/16/1999 - 2/26/1991 - 10/30/1980 - 7/10/1980 - 8/20/1975 |
| 16-09-316-006-0000 16-09-418-017-0000 16-10-103-040-0000 16-10-326-040-0000 16-10-309-001-00000 16-10-315-005-0000 16-10-315-005-0000 16-13-313-005-0000 16-13-313-005-0000 16-15-203-018-0000 16-15-203-018-0000 16-15-200-118-0000 17-18-312-067-0000 17-18-312-067-0000 17-18-312-067-0000 16-13-313-005-0000 17-18-312-067-0000 16-13-310-0000 16-13-310-0000 16-13-300-0000 16-13-300-0000 16-13-300-0000 16-13-300-0000 16-13-300-0000 16-13-300-0000 16-13-300-0000 16-13-300-0000 16-13-300-0000 16-13-310-0000 16-13-310-0000 16-13-310-0000 16-13-310-0000 16-13-310-0000 16-13-31-010-0000 16-13-310-0000 16-13-310-0000 16-13-311-010-0000 16-13-113-010-0000 16-13-113-010-0000 16-13-113-010-0000 16-13-113-010-0000 16-13-113-010-0000 16-14-200-008-0000 16-14-113-001-0000 16-14-200-000-0000 16-14-1200-000-00000 16-14-1200-000-00000 16-14-1200-000-000000000000000000000000000 | 149 N LOTUS AVE 166 N LA CROSSE AVE 4604 W HURON ST 4502 W WASHINGTON BLVD 4645 W LAKE ST 4648 W MAYPOLE AVE 1816 W 14TH ST 4009 W JACKSON BLVD 3049 W POLK ST 4052 W CARROLL AVE 4012 W MONROE ST 4311 W GLADYS AVE 1251 W ADAMS ST 1411 W FILLMORE ST 1216 W POLK ST 225 W POLK ST 3103 W MONROE ST 1827 W HASTINGS ST 2844 W LEXINGTON ST 3103 W MONROE ST 1827 W HASTINGS ST 2844 W LOURNOY ST 3426 W MONROE ST 3430 W MADISON ST 3416 W VAN BUREN ST 3356 W ADAMS ST 1127 S MOZART ST 1127 S MOZART ST 1127 S MOZART ST 1128 W ADAMS ST 3103 W FIFTH AVE 3855 W VAN BUREN ST 3531 W MADISON ST 3533 W MADISON ST 1849 W HASTINGS ST | Owned by City | RS-3 RT-4 M1-1 RT-4 PMD 9 M1-2 PD 30 RT-4 RT-4 RT-4 RT-4 RT-4 PD 30 RT-4 RM-5 PD 30 RT-4 RM-5 PD 30 RT-4 RM-5 RT-4 RT-4 RT-4 RT-4 RT-4 RT-4 RT-4 RT-4 | 28 AUSTIN 28 AUSTIN 28 AUSTIN 28 AUSTIN 28 WEST GARFIELD PARK 28 AUSTIN 28 WEST GARFIELD PARK 28 AUSTIN 28 NEST GARFIELD PARK 28 EAST GARFIELD PARK 28 EAST GARFIELD PARK 28 WEST GARFIELD PARK 28 WEST GARFIELD PARK 28 WEST GARFIELD PARK 28 WEST GARFIELD PARK 28 NEAR WEST SIDE 28 AUST GARFIELD PARK 28 EAST GARFIELD PARK 28 WEST GARFIELD PARK 28 WEST GARFIELD PARK 28 WEST GARFIELD PARK 28 MEST GARFIELD PARK 28 MEST GARFIELD PARK 28 EAST GARFIELD PARK 28 EAST GARFIELD PARK 28 MEST GARFIELD PARK 28 EAST GARFIELD PARK 28 MEST GARFIELD PARK 28 WEST | Unverified Unverified Unverified Unverified Unverified Unverified Unverified Verified Verified Verified Verified Verified Verified Unverified | 4/23/1968 - 4/23/1968 - 8/16/1999 - 2/26/1991 - 10/30/1980 - 7/10/1980 - 8/20/1975 |
| 16-09-316-006-0000 16-09-418-017-0000 16-10-103-040-0000 16-10-326-040-0000 16-10-309-001-00000 16-10-311-008-0000 16-10-315-005-00000 17-19-213-037-00000 16-13-313-005-00000 16-13-313-005-00000 16-15-220-018-00000 17-17-328-050-00000 17-17-328-050-00000 17-17-328-050-00000 17-17-328-050-00000 17-17-328-050-00000 17-18-312-067-00000 16-13-107-031-00000 16-13-107-031-00000 16-13-101-026-00000 16-13-101-026-00000 16-13-101-026-00000 16-13-101-026-00000 16-13-101-026-00000 16-13-101-026-00000 16-13-101-026-00000 16-13-101-026-00000 16-13-101-026-00000 16-13-101-000000 16-13-101-000000 16-13-101-0000000 16-13-101-000000000000000000000000000000 | 149 N LOTUS AVE 166 N LA CROSSE AVE 4604 W HURON ST 4502 W WASHINGTON BLVD 46458 W LAKE ST 4648 W MAYPOLE AVE 1816 W 14TH ST 4040 W JACKSON BLVD 3049 W POLK ST 4051 W CARROLL AVE 4012 W MONROE ST 4311 W GLADYS AVE 1251 W ADAMS ST 1411 W FILLMORE ST 1216 W POLK ST 1225 W HOSTINGS ST 2241 W LEXINGTON ST 3103 W MONROE ST 1827 W HASTINGS ST 2844 W ROSSEVELT RD 22 S WHIPPLE ST 3007 W MADISON ST 4326 W MONROE ST 4326 W MONROE ST 4350 W MADISON ST 4416 W ADAMS ST 606 S FRANCISCO AVE 1115 S MOZART ST 1127 S MOZART ST 1127 S MOZART ST 1127 S MOZART ST 1123 W FLOURNOY ST 4123 W ADAMS ST 3103 W FIFTH AVE 8355 W VAN BUREN ST 3353 W WADISON ST 4123 W ADAMS ST 3103 W FIFTH AVE 8355 W VAN BUREN ST 5331 W MADISON ST 15331 W MADISON ST | Owned by City | RS-3 RT-4 PMID 9 MI-1 RT-4 PMID 9 MI-2 PD 30 RT-4 RT-4 RT-4 RT-3 RT-4 PD 30 RT-4 RT-4 PD 30 RT-4 RM-5 PD 30 CT-4 RM-5 PD 30 RT-4 RM-5 RT-4 RT-4 RT-4 RT-4 RT-4 RT-4 RT-4 RT-4 | 28 AUSTIN 28 AUSTIN 28 AUSTIN 28 AUSTIN 28 WEST GARFIELD PARK 28 AUSTIN 28 WEST GARFIELD PARK 28 AUSTIN 28 WEST GARFIELD PARK 28 EAST GARFIELD PARK 28 WEST GARFIELD PARK 28 NEAR WEST SIDE 28 NEAR WEST SIDE 28 NEAR WEST SIDE 28 NEAR WEST SIDE 28 SAT GARFIELD PARK 28 EAST GARFIELD PARK 28 WEST GARFIELD PARK 28 WEST GARFIELD PARK 28 WEST GARFIELD PARK 28 WEST GARFIELD PARK 28 EAST GARFIELD PARK 28 WEST GARFIELD PARK 28 WEST GARFIELD PARK 28 EAST GARFIELD PARK | Unverified Unverified Unverified Unverified Unverified Verified Unverified | 4/23/1968 - 4/23/1968 - 8/16/1999 - 2/26/1991 - 10/30/1980 - 7/10/1980 - 8/20/1975 - - 9/2/1970 - 1/20/2000 - - - - - - - - - - - - - |
| 16-09-316-006-0000 16-09-418-017-0000 16-10-030-400-0000 16-10-326-400-0000 16-10-326-400-0000 16-10-315-005-0000 17-19-213-037-0000 16-13-313-005-0000 16-13-313-005-0000 16-13-313-005-0000 16-15-220-018-0000 17-17-113-051-0000 17-17-113-051-0000 17-17-113-051-0000 17-18-312-067-0000 16-13-311-008-0000 16-13-311-008-0000 16-13-310-0000 16-13-310-0000 16-13-307-007-0000 16-13-307-007-0000 16-13-307-007-0000 16-13-307-007-0000 16-13-307-007-0000 16-13-307-007-0000 16-13-307-007-0000 16-13-307-007-0000 16-13-307-007-0000 16-13-301-0000 16-13-301-00000 16-13-301-00000 16-13-301-00000 16-13-301-00000 16-13-301-00000 16-13-301-00000 16-13-301-00000 16-13-301-00000 16-13-301-00000 16-13-301-00000 16-13-301-00000 16-13-301-00000 16-13-1000000 16-13-1000000 16-14-100-000000000000000000000000000000 | 149 N LOTUS AVE 166 N LA CROSSE AVE 4604 W HURON ST 4502 W WASHINGTON BLVD 46458 W LAKE ST 4409 W LAKE ST 4409 W LAKE ST 4409 W JAKE ST 4648 W MAYPOLE AVE 1816 W 14TH ST 4012 W MONNOE ST 4012 W MONNOE ST 4012 W ADAMS ST 1411 W FILMORE ST 2126 W POLK ST 2841 W LEXINGTON ST 3103 W MONROE ST 1827 W HASTINGS ST 2844 W ROSSEVELT RD 22 S WHIPPLE ST 3007 W MADISON ST 2843 W FLOURNOY ST 4316 W VAN BUREN ST 3356 W ADAMS ST 1127 S MOZART ST 1127 S MOZART ST 1127 S MOZART ST 1127 S MOZART ST 1128 W ADAMS ST 1129 W FLOURNOY ST 1416 W VAN BUREN ST 3356 W ADAMS ST 1215 S MOZART ST 1127 S MOZART ST 1127 S MOZART ST 1233 W MADISON ST 1333 W MADISON ST 1348 W HASTINGS ST 1353 W MADISON ST 1353 W MADISON ST 1353 W MADISON ST 1353 W MADISON ST 13533 W MADISON ST 1363 W HASTINGS ST 1363 W HASTINGS ST 1363 W HASTINGS ST 1363 W MADISON ST 1363 W MADISON ST 1363 W MADISON ST | Owned by City | RS-3 RT-4 PMID 9 M1-1 PMD 9 M1-2 PD 30 RT-4 RT-4 RT-4 RT-4 PD 30 RT-4 PD 30 RT-4 PD 30 RT-4 PD 30 RT-4 RM-5 PD 30 C1-3 RT-4 RM-5 PD 30 C1-3 RT-4 RM-5 RT-4 RM-5 RT-4 RT-4 RT-4 RT-4 RT-4 RT-4 RT-4 RT-4 | 28 AUSTIN 28 AUSTIN 28 AUSTIN 28 WEST GARFIELD PARK 28 AUSTIN 28 WEST GARFIELD PARK 28 AUSTIN 28 WEST GARFIELD PARK 28 AUSTIN 28 NEAR WEST SIDE 28 WEST GARFIELD PARK 28 NEAR WEST SIDE 28 SAST GARFIELD PARK 28 AUST GARFIELD PARK 28 AUST GARFIELD PARK 28 EAST GARFIELD PARK 28 EAST GARFIELD PARK 28 EAST GARFIELD PARK 28 EAST GARFIELD PARK 28 WEST GARFIELD PARK 28 WEST GARFIELD PARK 28 WEST GARFIELD PARK 28 WEST GARFIELD PARK 28 EAST GARFIELD PARK 28 WEST GARFIELD PARK 28 EAST GARF | Unverified Unverified Unverified Unverified Unverified Unverified Unverified Verified Verified Verified Verified Verified Verified Verified Unverified Verified Verified | 4/23/1968 - 4/23/1968 - 8/16/1999 - 2/26/1991 - 10/30/1980 - 7/10/1980 - 8/20/1975 |
| 16-09-316-006-0000 16-09-418-017-0000 16-10-30-400-0000 16-10-326-040-0000 16-10-309-001-00000 16-10-315-005-00000 16-10-315-005-00000 16-13-313-005-0000 16-13-313-005-0000 16-15-203-018-0000 16-15-203-018-0000 16-15-200-18-0000 17-18-312-067-0000 16-13-313-005-0000 17-18-312-067-0000 16-13-310-0000 17-19-213-012-0000 16-13-310-0000 16-13-310-0000 16-13-310-0000 16-13-310-0000 16-13-310-0000 16-13-310-0000 16-13-310-0000 16-13-310-0000 16-13-310-0000 16-13-310-0000 16-13-310-0000 16-13-310-0000 16-13-310-0000 16-13-310-0000 16-13-310-0000 16-13-310-0000 16-13-310-0000 16-13-310-0000 16-13-310-0000 16-13-310-0000 16-13-310-0000 16-13-310-0000 16-13-310-0000 16-13-311-00000 16-13-311-00000 16-13-311-00000 16-13-311-00000 16-13-311-00000 16-13-311-00000 16-13-311-00000 16-13-311-00000 16-13-311-00000 16-13-311-00000 16-13-311-00000 16-13-311-00000 16-13-311-00000 16-13-311-00000 16-13-311-00000 16-13-311-00000 16-13-311-000000 16-13-311-000000 16-13-311-000000 16-13-311-000000 16-13-311-000000 16-13-311-00000000 16-13-311-000000000000000000000000000000 | 149 N LOTUS AVE 166 N LA CROSSE AVE 4604 W HURON ST 4502 W WASHINGTON BLVD 4645 W LAKE ST 4648 W MAYPOLE AVE 1816 W 14TH ST 4009 W JACKSON BLVD 3049 W POLK ST 4052 W CARROLL AVE 4012 W MONROE ST 4311 W GLADYS AVE 1251 W ADAMS ST 1411 W FILLMORE ST 1216 W POLK ST 1216 W POLK ST 225 W HOSTINGS ST 1827 W HASTINGS ST 2844 W LEXINGTON ST 3103 W MONROE ST 1827 W HASTINGS ST 2844 W LOWNON ST 3426 W HONNOE ST 1827 W HASTINGS ST 2844 W ROOSEVELT RD 22 S WHIPPLE ST 3007 W MADISON ST 3426 W MONROE ST 4316 W MONROE ST 4326 W MONROE ST 4326 W MONROE ST 4326 W MONROE ST 4329 W HADISON ST 3456 W MONROE ST 3356 W ADAMS ST 1127 S MOZART ST 1127 S MOZART ST 1127 S MOZART ST 1127 S MOZART ST 1123 W ADAMS ST 3103 W FIFTH AVE 8855 W VAN BUREN ST 3531 W MADISON ST 15331 W MADISON ST 15331 W MADISON ST 15333 W MADISON ST 15331 W LAKE ST 1540 W LAKE ST | Owned by City | RS-3 RT-4 M1-1 RT-4 PMD 9 M1-2 PD 30 RT-4 RT-4 RT-4 RT-4 RT-4 PD 30 RT-4 RM-5 PD 30 RT-4 RM-5 RT-4 RT-4 RT-4 RT-4 RT-4 RT-4 RT-4 RT-4 | 28 AUSTIN 28 AUSTIN 28 AUSTIN 28 AUSTIN 28 WEST GARFIELD PARK 28 AUSTIN 28 WEST GARFIELD PARK 28 AUSTIN 28 WEST GARFIELD PARK 28 EAST GARFIELD PARK 28 EAST GARFIELD PARK 28 WEST GARFIELD PARK 28 NEAR WEST SIDE 28 AUST GARFIELD PARK 28 EAST GARFIELD PARK 28 WEST GARFIELD PARK 28 WEST GARFIELD PARK 28 WEST GARFIELD PARK 28 WEST GARFIELD PARK 28 EAST GARFIELD PARK 28 WEST GARFIELD PARK 28 EAST GARFIELD PARK 28 E | Unverified Unverified Unverified Unverified Unverified Unverified Unverified Verified Verified Verified Verified Verified Verified Unverified Verified Verified Verified Verified Verified Verified | 4/23/1968 - 4/23/1968 - 8/16/1999 - 2/26/1991 - 10/30/1980 - 7/10/1980 - 8/20/1975 |
| 16-09-316-006-0000 16-09-418-017-0000 16-10-303-040-0000 16-10-309-001-0000 16-10-309-001-0000 16-10-315-005-0000 17-19-213-037-0000 16-13-313-005-0000 16-13-313-005-0000 16-15-220-018-0000 16-15-220-018-0000 17-17-213-037-0000 16-15-220-018-0000 17-17-13-05-0000 17-17-13-05-0000 17-18-312-067-0000 16-13-101-0000 16-13-101-0000 16-13-101-0000 16-13-101-0000 16-13-101-0000 16-13-302-0000 16-13-302-0000 16-13-303-0000 16-13-303-0000 16-13-303-0000 16-13-303-0000 16-13-303-0000 16-13-303-0000 16-13-303-0000 16-13-303-0000 16-13-303-0000 16-13-303-0000 16-13-303-0000 16-13-303-0000 16-13-303-0000 16-13-303-0000 16-13-303-0000 16-13-303-0000 16-13-303-0000 16-13-303-0000 16-13-303-0000 16-13-303-0000 16-13-303-0000 16-13-303-0000 16-13-303-0000 16-13-303-0000 16-13-303-0000 16-13-303-0000 16-13-303-0000 16-13-103-00000 16-13-103-00000 16-13-103-00000 16-13-103-00000 16-13-103-00000 16-13-103-00000 16-13-103-00000 16-13-103-00000 16-13-103-00000 16-13-11-411-000000 16-11-410-0000000 16-11-411-0000000 16-11-411-000000000000000000000000000000 | 149 N LOTUS AVE 166 N LA CROSSE AVE 4604 W HURON ST 4502 W WASHINGTON BLVD 46458 W LAKE ST 4648 W MAYPOLE AVE 1816 W 14TH ST 4040 W JACKSON BLVD 3049 W POLK ST 4052 W CARROLL AVE 4012 W MONROE ST 4311 W GLADYS AVE 1251 W ADAMS ST 1411 W FILLMORE ST 1216 W POLK ST 2126 W POLK ST 225 W HOSTINGS ST 2841 W LEXINGTON ST 3103 W MONROE ST 1827 W HASTINGS ST 2844 W ROOSEVELT RD 22 S WHIPPLE ST 3007 W MADISON ST 4326 W MONROE ST 4330 S W MADISON ST 4416 W ADAMS ST 4508 W MADISON ST 475 W MADISON ST 475 W MADISON ST 475 W MADISON ST 475 W MADISON ST 1127 S MOZART ST 1128 S W ADAMS ST 3103 W FIFTH AVE 3855 W VAN BUREN ST 3533 W MADISON ST 15333 W MADISON ST 15333 W MADISON ST 1549 W HASTINGS ST 4505 W HASTINGS ST 4505 W ALAKE ST 3354 W ALAKE ST 3354 W ALAKE ST 3354 W ALAKE ST 3354 W WALNUT ST | Owned by City | RS-3 RT-4 PMID 9 MI-1 RT-4 PMID 9 MI-2 PD 30 RT-4 RT-4 RT-4 RT-3 RT-4 PD 30 RT-4 RT-4 PD 30 RT-4 RM-5 PD 30 CI-3 RT-4 RM-5 PD 30 RT-4 RM-5 RT-4 RT-4 RT-4 RT-4 RT-4 RT-4 RT-4 RT-4 | 28 AUSTIN 28 AUSTIN 28 AUSTIN 28 AUSTIN 28 WEST GARFIELD PARK 28 AUSTIN 28 WEST GARFIELD PARK 28 AUSTIN 28 WEST GARFIELD PARK 28 EAST GARFIELD PARK 28 WEST GARFIELD PARK 28 NEAR WEST SIDE 28 EAST GARFIELD PARK 28 WEST GARFIELD PARK 28 WEST GARFIELD PARK 28 WEST GARFIELD PARK 28 EAST GARFIELD PARK 28 WEST GARFIELD PARK 28 EAST GARFIELD PARK 28 E | Unverified Unverified Unverified Unverified Unverified Unverified Unverified Verified Verified Verified Verified Verified Verified Verified Unverified Verified Verified Verified Verified Verified Verified Verified Partially Verified | 4/23/1968 - 4/23/1968 - 8/16/1999 - 2/26/1991 - 10/30/1980 - 7/10/1980 - 8/20/1975 |
| 16-09-316-006-0000 16-09-418-017-0000 16-10-030-400-0000 16-10-326-040-0000 16-10-326-040-0000 16-10-315-005-0000 17-19-213-037-0000 16-13-313-005-0000 16-13-313-005-0000 16-13-313-005-0000 16-15-220-018-0000 17-17-113-051-0000 17-17-113-051-0000 17-17-113-051-0000 17-17-13-051-0000 17-18-312-067-0000 16-13-311-008-0000 16-13-311-008-0000 16-13-310-0000 16-13-310-0000 16-13-307-007-0000 16-13-307-007-0000 16-13-307-007-0000 16-13-307-007-0000 16-13-307-007-0000 16-13-307-007-0000 16-13-303-0000 16-13-303-0000 16-13-301-00000 16-13-301-00000 16-13-301-00000 16-13-301-00000 16-13-301-00000 16-13-301-00000 16-13-301-00000 16-13-301-00000 16-13-301-00000 16-13-301-00000 16-13-301-00000 16-13-301-00000 16-13-1000000 16-13-1000000 16-13-1000000 16-14-100-000000000000000000000000000000 | 149 N LOTUS AVE 166 N LA CROSSE AVE 4604 W HURON ST 4502 W WASHINGTON BLVD 46458 W LAKE ST 4409 W LAKE ST 4409 W LAKE ST 4409 W JAKE ST 4648 W MAYPOLE AVE 1816 W 14TH ST 4012 W MONNOE ST 4012 W MONNOE ST 4311 W GLADYS AVE 1251 W ADAMS ST 1111 W FILLMORE ST 1126 W POLK ST 12841 W LEXINGTON ST 1303 W MONROE ST 1827 W HASTINGS ST 2844 W ROSSEVELT RD 22 S WHIPPLE ST 3007 W MADISON ST 2843 W FLOURNOY ST 4316 W VAN BUREN ST 3356 W ADAMS ST 1127 S MOZART ST 1127 S MOZART ST 1127 S MOZART ST 1127 S MOZART ST 1123 W ADAMS ST 1303 W MADISON ST 1416 W VAN BUREN ST 13356 W ADAMS ST 1056 S FRANCISCO AVE 1115 S MOZART ST 1127 S MOZART ST 1127 S MOZART ST 1323 W HADISON ST 1333 W MADISON ST 1349 W HADISON ST 13531 W MADISON ST 13531 W MADISON ST 1369 W HADISON ST | Owned by City | RS-3 RT-4 PMID 9 M1-1 PMD 9 M1-2 PD 30 RT-4 RT-4 RT-4 RT-4 PD 30 RT-4 RT-4 PD 30 RT-4 PD 30 RT-4 RM-5 PD 30 C1-3 RT-4 RM-5 PD 30 C1-3 RT-4 RM-5 RT-4 RM-5 RT-4 RT-4 RT-4 RT-4 RT-4 RT-4 RT-4 RT-4 | 28 AUSTIN 28 AUSTIN 28 AUSTIN 28 WEST GARFIELD PARK 28 AUSTIN 28 WEST GARFIELD PARK 28 AUSTIN 28 WEST GARFIELD PARK 28 AUSTIN 28 NEAR WEST SIDE 28 WEST GARFIELD PARK 28 NEAR WEST SIDE 28 SAST GARFIELD PARK 28 AUST GARFIELD PARK 28 AUST GARFIELD PARK 28 EAST GARFIELD PARK 28 EAST GARFIELD PARK 28 EAST GARFIELD PARK 28 EAST GARFIELD PARK 28 WEST GARFIELD PARK 28 WEST GARFIELD PARK 28 WEST GARFIELD PARK 28 MEST GARFIELD PARK 28 EAST GARFIELD PARK 28 WEST GARFIELD PARK 28 EAST GARFIELD | Unverified Unverified Unverified Unverified Unverified Unverified Unverified Verified Verified Verified Verified Verified Verified Verified Unverified Verified | 4/23/1968 - 8/16/1999 - 2/26/1991 - 10/30/1980 - 7/10/1980 - 8/20/1975 |
| 16-09-316-006-0000 16-09-418-017-0000 16-10-30-400-0000 16-10-30-400-0000 16-10-309-001-00000 16-10-315-005-00000 16-10-315-005-00000 16-13-313-005-00000 16-13-313-005-00000 16-15-203-018-00000 16-15-203-018-00000 17-18-312-067-00000 16-13-313-005-00000 17-18-312-067-00000 16-13-107-005-00000 16-13-107-005-00000 16-13-107-005-00000 16-13-107-005-00000 16-13-107-005-00000 16-13-107-005-00000 16-13-107-005-00000 16-13-107-005-00000 16-13-107-005-000000 16-13-107-005-0000000000000000000000000000000 | 149 N LOTUS AVE 166 N LA CROSSE AVE 4604 W HURON ST 4502 W WASHINGTON BLVD 4645 W LAKE ST 4648 W MAYPOLE AVE 1816 W 14TH ST 4009 W JACKSON BLVD 3049 W POLK ST 4052 W CARROLL AVE 4012 W MONROE ST 4311 W GLADYS AVE 1251 W ADAMS ST 1411 W FILLMORE ST 1216 W POLK ST 1216 W POLK ST 13103 W MONROE ST 1827 W HASTINGS ST 2844 W LEXINGTON ST 3103 W MONROE ST 1827 W HASTINGS ST 2844 W ROOSEVELT RD 22 S WHIPPLE ST 3007 W MADISON ST 3426 W MONROE ST 4316 W MONROE ST 4319 W MADISON ST 4116 W AND ST 4309 W MADISON ST 4116 W AND ST 4309 W MADISON ST 4116 W AND ST 4309 W MADISON ST 4116 W JAM BUREN ST 3356 W ADAMS ST 1127 S MOZART ST 1127 S MOZART ST 1127 S MOZART ST 1128 W ADAMS ST 3103 W FIFTH AVE 855 W VAM BUREN ST 3531 W MADISON ST 45331 W MADISON ST 45331 W MADISON ST 4128 W ADAMS ST 31313 W HIPTH AVE 855 W VAM BUREN ST 3531 W MADISON ST 4508 W FULTON ST 3531 W MADISON ST 4508 W FULTON ST 3531 W MADISON ST 4508 W FULTON ST 3531 W MADISON ST 3533 W MADISON ST 3540 W LAKE ST 3253 W WALNUT ST 4128 W LAKE ST | Owned by City | RS-3 RT-4 M1-1 RT-4 PMD 9 M1-2 PD 30 RT-4 RT-4 RT-4 RT-4 PD 30 RT-4 RT-5 PD 30 RT-4 RM-5 B3-3 RT-4 RM-5 B3-3 RT-4 RM-5 B3-3 RT-4 RM-5 B3-3 RT-4 RT-4 RM-5 B3-3 RT-4 RT-4 RT-4 RT-4 RT-5 RT-4 RT-4 RT-5 RT-4 RT-6 RT-7 RT-1 RT-1 RT-1 RT-1 RT-1 RT-1 RT-1 RT-1 | 28 AUSTIN 28 AUSTIN 28 AUSTIN 28 AUSTIN 28 WEST GARFIELD PARK 28 AUSTIN 28 WEST GARFIELD PARK 28 AUSTIN 28 WEST GARFIELD PARK 28 EAST GARFIELD PARK 28 EAST GARFIELD PARK 28 WEST GARFIELD PARK 28 WEST GARFIELD PARK 28 WEST GARFIELD PARK 28 WEST GARFIELD PARK 28 MEST GARFIELD PARK 28 NEAR WEST SIDE 28 AUST GARFIELD PARK 28 EAST GARFIELD PARK 28 WEST GARFIELD PARK 28 EAST GARFIELD PARK 28 WEST GARFIELD PARK 28 WEST GARFIELD PARK 28 WEST GARFIELD PARK 28 EAST | Unverified Unverified Unverified Unverified Unverified Verified Verified Verified Verified Verified Verified Verified Verified Verified Unverified Verified | 4/23/1968 - 4/23/1968 - 8/16/1999 - 2/26/1991 - 10/30/1980 - 7/10/1980 - 8/20/1975 |
| 16-09-316-006-0000 16-09-418-017-0000 16-10-308-00-0000 16-10-309-001-00000 16-10-309-001-00000 16-10-315-005-00000 17-19-213-037-00000 16-13-313-005-00000 16-13-313-005-00000 16-15-220-018-00000 17-17-13-031-000000 17-17-13-031-00000 17-17-13-031-00000 17-18-312-067-00000 17-18-312-067-00000 16-13-311-008-00000 17-19-213-012-00000 16-13-101-026-00000 16-13-101-026-00000 16-13-101-026-00000 16-13-101-026-00000 16-13-101-026-00000 16-13-101-026-00000 16-13-101-026-00000 16-13-101-026-00000 16-13-101-026-00000 16-13-101-026-00000 16-13-101-026-00000 16-13-101-026-0000000000000000000000000000000 | 149 N LOTUS AVE 166 N LA CROSSE AVE 4604 W HURON ST 4502 W WASHINGTON BLVD 46458 W LAKE ST 4409 W LAKE ST 4409 W LAKE ST 4408 W JAKE ST 4404 W JACKSON BLVD 3049 W POLK ST 4051 W CARROLL AVE 4012 W MONROE ST 4311 W GLADYS AVE 1251 W ADAMS ST 1411 W FILLMORE ST 1215 W POLK ST 1216 W POLK ST 1225 W POLK ST 1225 W HONROE ST 1303 W MONROE ST 1303 W MONROE ST 1327 W HASTINGS ST 2844 W ROOSEVELT RD 22 S WHIPPLE ST 3007 W MADISON ST 3426 W MONROE ST 4309 W MADISON ST 3426 W MONROE ST 4309 W MADISON ST 1315 W ADAMS ST 1127 S MOZART ST 1127 S MOZART ST 1127 S MOZART ST 1127 S MOZART ST 1128 W FLOTRINOY ST 1333 W W HEFTH AVE 3855 W VAN BUREN ST 3333 W MADISON ST 1349 W HASTINGS ST 1849 W WALNUT ST 13402 W WALNUT ST 13428 W LAKE ST 13540 W WALNUT ST 1428 W LAKE ST 1365 W CARROLL AVE | Owned by City | RS-3 RT-4 PMID 9 MI-1 RT-4 PMID 9 MI-2 PD 30 RT-4 RT-4 RT-4 RT-3 RT-4 RT-5 PD 30 C1-3 RT-4 RM-5 PD 30 C1-3 RT-4 RM-5 RT-4 RM-5 B3-2 RT-4 RM-5 B3-3 RT-4 RM-5 B3-3 RT-4 RM-5 B3-2 RT-4 RM-5 B3-3 RT-4 RT-4 RT-4 RT-4 RT-4 RT-4 RT-4 RT-4 | 28 AUSTIN 28 AUSTIN 28 AUSTIN 28 AUSTIN 28 WEST GARFIELD PARK 28 AUSTIN 28 WEST GARFIELD PARK 28 AUSTIN 28 WEST GARFIELD PARK 28 EAST GARFIELD PARK 28 WEST GARFIELD PARK 28 NEAR WEST SIDE 28 NEAR WEST SIDE 28 NEAR WEST SIDE 28 NEAR WEST SIDE 28 SAT GARFIELD PARK 28 EAST GARFIELD PARK 28 WEST GARFIELD PARK 28 WEST GARFIELD PARK 28 EAST GARFIELD PARK 2 | Unverified Unverified Unverified Unverified Unverified Unverified Unverified Verified Verified Verified Verified Verified Verified Verified Unverified Verified Unverified Verified Verified Verified Verified Verified Unverified | 4/23/1968 - 8/16/1999 - 2/26/1991 - 10/30/1980 - 7/10/1980 - 8/20/1975 |
| 16-09-316-006-0000 16-09-418-017-0000 16-10-030-400-0000 16-10-326-040-0000 16-10-326-040-0000 16-10-315-005-0000 17-19-213-037-0000 16-13-313-005-0000 16-13-313-005-0000 16-13-313-005-0000 16-15-220-018-0000 17-17-113-051-0000 17-17-113-051-0000 17-17-113-051-0000 17-17-13-051-0000 17-18-312-067-0000 16-13-311-008-0000 16-13-311-008-0000 16-13-311-008-0000 16-13-310-0000 16-13-310-0000 16-13-310-0000 16-13-307-007-0000 16-13-307-007-0000 16-13-307-007-0000 16-13-307-007-0000 16-13-307-007-0000 16-13-303-0000 16-13-303-0000 16-13-303-0000 16-13-301-00000 16-13-301-00000 16-13-301-00000 16-13-301-00000 16-13-301-00000 16-13-301-00000 16-13-301-00000 16-13-301-00000 16-13-301-00000 16-13-301-00000 16-13-1000000 16-11-11-1000000 16-11-11-1000000 16-11-11-1000000 16-11-11-1000000 16-11-11-1000000 16-11-11-1000000 16-11-11-1000000 16-11-11-1000000 16-11-11-1000000 16-11-11-1000000 16-11-11-1000000 16-11-11-1000000 16-11-11-1000000 16-11-11-1000000 16-11-11-1000000 16-11-11-1000000 16-11-11-1000000 16-11-11-1000000 | 149 N LOTUS AVE 166 N LA CROSSE AVE 4604 W HURON ST 4502 W WASHINGTON BLVD 46458 W LAKE ST 4409 W LAKE ST 4409 W LAKE ST 4409 W LAKE ST 4409 W JACKSON BLVD 3049 W POLK ST 4012 W OMNOROE ST 4311 W GLADYS AVE 1251 W ADAMS ST 1111 W FILLMORE ST 1125 W POLK ST 12841 W LEXINGTON ST 1303 W MONROE ST 1827 W HASTINGS ST 2844 W ROSSEVELT RD 22 S WHIPPLE ST 3007 W MADISON ST 24843 W FLOURNOY ST 34026 W MONROE ST 1410 W AND BUREN ST 1355 W ADAMS ST 1127 S MOZART ST 1127 S MOZART ST 1127 S MOZART ST 1127 S MOZART ST 1128 W ADAMS ST 1303 W MADISON ST 1418 W YAN BUREN ST 13356 W ADAMS ST 1056 S FRANCISCO AVE 1115 S MOZART ST 1127 S MOZART ST 1127 S MOZART ST 1333 W MADISON ST 1439 W HASTINGS ST 15331 W MADISON ST 1849 W HASTINGS ST 15331 W MADISON ST 1849 W HASTINGS ST 1530 W HASTINGS ST 1531 W MADISON ST 13412 W LAKE ST 1352 W WALNUT ST 14128 W LAKE ST 13549 W WALNUT ST 14128 W LAKE ST 14357 W CARROLL AVE 18522 W WASHINGTON BLVD | Owned by City | RS-3 RT-4 M1-1 RT-4 PMD 9 M1-2 PD 30 RT-4 RT-4 RT-4 RT-4 PD 30 RT-4 RT-4 PD 30 RT-4 RM-5 PD 30 C1-3 RT-4 RM-5 PD 30 C1-3 RT-4 RM-5 RT-4 RM-5 B3-3 RT-4 RT-4 RT-4 RT-4 RT-4 RT-4 RT-4 RT-4 | 28 AUSTIN 28 AUSTIN 28 AUSTIN 28 WEST GARFIELD PARK 28 AUSTIN 28 WEST GARFIELD PARK 28 AUSTIN 28 WEST GARFIELD PARK 28 AUSTIN 28 NEAR WEST SIDE 28 WEST GARFIELD PARK 28 NEAR WEST SIDE 28 SAST GARFIELD PARK 28 AUST GARFIELD PARK 28 AUST GARFIELD PARK 28 EAST GARFIELD PARK 28 EAST GARFIELD PARK 28 EAST GARFIELD PARK 28 WEST GARFIELD PARK 28 WEST GARFIELD PARK 28 WEST GARFIELD PARK 28 MEST GARFIELD PARK 28 MEST GARFIELD PARK 28 EAST GARFIELD PARK 28 MEST GARFIELD PARK 28 WEST GARFIELD PARK 28 WEST GARFIELD PARK 28 WEST GARFIELD PARK 28 WEST GARFIELD PARK 28 EAST GARFIELD | Unverified Unverified Unverified Unverified Unverified Unverified Unverified Verified Verified Verified Verified Verified Verified Unverified Verified | 4/23/1968 - 8/16/1999 - 2/26/1991 - 10/30/1980 - 7/10/1980 - 8/20/1975 |
| 16-09-316-006-0000 16-09-418-017-0000 16-10-308-00-0000 16-10-309-001-00000 16-10-309-001-00000 16-10-315-005-00000 17-19-213-037-00000 16-13-313-005-00000 16-13-313-005-00000 16-15-203-013-00000 16-15-203-013-0000000000000000000000000000000 | 149 N LOTUS AVE 166 N LA CROSSE AVE 4604 W HURON ST 4502 W WASHINGTON BLVD 4645 W LAKE ST 4648 W MAYPOLE AVE 1816 W 14TH ST 4009 W JACKSON BLVD 3049 W POLK ST 4052 W CARROLL AVE 4012 W MONROE ST 4311 W GLADYS AVE 1251 W ADAMS ST 1411 W FILLMORE ST 1216 W POLK ST 1216 W POLK ST 1216 W POLK ST 1225 W WONROE ST 1827 W HASTINGS ST 1828 W HONROE ST 1827 W HASTINGS ST 1828 W HONROE ST 1827 W HASTINGS ST 1828 W HONROE ST 1828 W W HONROE ST 1303 W MADISON ST 1416 W ADAMS ST 1410 ST 1416 W ADAMS ST 1417 S MOZART ST 1127 S MOZART ST 1127 S MOZART ST 1127 S MOZART ST 1128 W ADAMS ST 1129 W FLOURNOY ST 1128 W ADAMS ST 1129 W FLOURNOY ST 1129 W ADAMS ST 1121 S MOZART ST 1127 S MOZART ST 1127 S MOZART ST 1128 W ADAMS ST 1129 W FLOURNOY ST 1129 W FLOURNOY ST 1123 W ADAMS ST 1129 W FLOURNOY ST 1123 W ADAMS ST 1129 W FLOURNOY ST 1123 W ADAMS ST 1129 W FLOURNOY ST 1129 W FLOURNOY ST 1123 W ADAMS ST 1124 W ADAMS ST 1125 W ADAMS ST 1126 W WALNUT ST 1428 W LAKE ST 1428 W LAKE ST 1428 W LAKE ST 1428 W WASHINGTON BLVD 131 N KEELER AVE | Owned by City | RS-3 RT-4 M1-1 RT-4 PMD 9 M1-2 PD 30 RT-4 RT-4 RT-4 RT-4 PD 30 RT-4 RT-5 PD 30 RT-4 RM-5 B3-3 RT-4 RM-5 B3-3 RT-4 RM-5 B3-3 RT-4 RM-5 B3-3 RT-4 RT-4 RT-4 RT-4 RT-4 RT-4 RT-4 RT-4 | 28 AUSTIN 28 AUSTIN 28 AUSTIN 28 AUSTIN 28 WEST GARFIELD PARK 28 AUSTIN 28 WEST GARFIELD PARK 28 AUSTIN 28 WEST GARFIELD PARK 28 EAST GARFIELD PARK 28 EAST GARFIELD PARK 28 WEST GARFIELD PARK 28 WEST GARFIELD PARK 28 WEST GARFIELD PARK 28 WEST GARFIELD PARK 28 MEST SIDE 28 NEAR WEST SIDE 28 NEAR WEST SIDE 28 NEAR WEST SIDE 28 NEAR WEST SIDE 28 SATS GARFIELD PARK 28 EAST GARFIELD PARK 28 WEST GARFIELD PARK 28 WEST GARFIELD PARK 28 WEST GARFIELD PARK 28 EAST G | Unverified Unverified Unverified Unverified Unverified Unverified Verified Verified Verified Verified Verified Verified Verified Unverified Verified Unverified Unverified Unverified Unverified Unverified Unverified | 4/23/1968 - 8/16/1999 - 2/26/1991 - 10/30/1980 - 7/10/1980 - 8/20/1975 |
| 16-09-316-006-0000 16-09-418-017-0000 16-10-308-00-0000 16-10-309-001-00000 16-10-309-001-00000 16-10-315-005-00000 17-19-213-037-00000 16-13-313-005-00000 16-13-313-005-00000 16-15-220-018-00000 17-17-13-031-00000 17-17-13-031-00000 17-17-13-031-00000 17-18-312-067-00000 17-18-312-067-00000 17-18-312-067-00000 16-13-311-008-00000 17-19-213-012-00000 16-13-101-026-00000 16-13-101-026-00000 16-13-101-026-00000 16-13-101-026-00000 16-13-101-026-00000 16-13-101-026-00000 16-13-101-026-00000 16-13-101-026-00000 16-13-101-026-00000 16-13-101-026-00000 16-13-101-026-00000 16-13-101-026-00000 16-13-101-026-00000 16-13-101-026-00000 16-13-101-026-00000 16-13-101-026-00000 16-13-101-000000 16-13-101-000000 16-13-101-000000000000000000000000000000 | 149 N LOTUS AVE 166 N LA CROSSE AVE 4604 W HURON ST 4502 W WASHINGTON BLVD 46458 W LAKE ST 4409 W LAKE ST 4409 W LAKE ST 4409 W JAKE ST 4404 W JACKSON BLVD 3049 W POLK ST 4012 W MONROE ST 4311 W GLADYS AVE 1251 W ADAMS ST 1411 W FILLMORE ST 1215 W POLK ST 1216 W POLK ST 1225 W HOLK ST 1225 W HOLK ST 1230 W MONROE ST 1303 W MONROE ST 1302 W HOSEVELT RD 122 S WHIPPLE ST 1300 W MONROE ST 1327 W HASTINGS ST 2844 W ROOSEVELT RD 122 S WHIPPLE ST 1307 W MODISON ST 1426 W MONROE ST 1421 W HASTINGS ST 1426 W MONROE ST 14308 W MADISON ST 1426 W MONROE ST 14308 W MADISON ST 1416 W LOWNOY ST 1326 W ADAMS ST 1127 S MOZART ST 1127 S MOZART ST 1127 S MOZART ST 1127 S MOZART ST 1128 W FLOTRINOY ST 1303 W FIFTH AVE 1353 W WADISON ST 1353 W WADISON ST 1353 W MADISON ST 1353 W WADISON ST 1353 W MADISON ST 1353 W MADISON ST 1353 W MADISON ST 1353 W WADISON ST 1369 W WASTINGS ST 1469 W WASTINGS ST 1470 W WASTINGS ST 1480 W LAKE ST 1481 W LEKER AVE 131 N PULASKI RD | Owned by City | RS-3 RT-4 PMID 9 MI-1 RT-4 PMID 9 MI-2 PD 30 RT-4 RT-4 RT-4 RT-3 RT-4 RT-5 PD 30 C1-3 RT-4 RM-5 PD 30 C1-3 RT-4 RM-5 RT-4 RT-4 RT-4 RT-4 RT-4 RT-4 RT-4 RT-4 | 28 AUSTIN 28 AUSTIN 28 AUSTIN 28 WEST GARFIELD PARK 28 AUSTIN 28 WEST GARFIELD PARK 28 NEAR WEST SIDE 28 NEAR WEST SIDE 28 NEAR WEST SIDE 28 NEAR WEST SIDE 28 SAST GARFIELD PARK 28 EAST GARFIELD PARK 28 EAST GARFIELD PARK 28 TO ARTIFLED PARK 28 EAST GARFIELD PARK 28 WEST GARFIELD PARK 28 WEST GARFIELD PARK 28 WEST GARFIELD PARK 28 EAST GARFIELD PARK 28 WEST GARFIELD PARK 28 EAST GARFIELD PARK | Unverified Unverified Unverified Unverified Unverified Unverified Unverified Unverified Verified Verified Verified Verified Verified Verified Unverified | 4/23/1968 - 8/16/1999 - 2/26/1991 - 10/30/1980 - 7/10/1980 - 8/20/1975 |
| 16-09-316-006-0000 16-09-418-017-0000 16-10-308-00-0000 16-10-309-001-00000 16-10-309-001-00000 16-10-315-005-00000 17-19-213-037-00000 16-13-313-005-00000 16-13-313-005-00000 16-15-203-013-00000 16-15-203-013-0000000000000000000000000000000 | 149 N LOTUS AVE 166 N LA CROSSE AVE 4604 W HURON ST 4502 W WASHINGTON BLVD 4645 W LAKE ST 4648 W MAYPOLE AVE 1816 W 14TH ST 4009 W JACKSON BLVD 3049 W POLK ST 4052 W CARROLL AVE 4012 W MONROE ST 4311 W GLADYS AVE 1251 W ADAMS ST 1411 W FILLMORE ST 12154 W ADAMS ST 1411 W FILLMORE ST 12154 W ADAMS ST 1411 W FILLMORE ST 1225 W POLK ST 225 W HONNORE ST 1827 W HASTINGS ST 1827 W HASTINGS ST 1828 W HASTINGS ST 1828 W HONNORE ST 1828 W HONNORE ST 1829 W HASTINGS ST 1821 W HASTINGS ST 1824 W ROOSEVELT RD 22 S WHIPPLE ST 3007 W MADISON ST 1840 W MONROE ST 1850 W ADAMS ST 115 S MOZART ST 1127 S MOZART ST 1127 S MOZART ST 1127 S MOZART ST 1127 S MOZART ST 1128 W ADAMS ST 1033 W MADISON ST 1413 W ADAMS ST 1031 W MADISON ST 18313 W MADISON ST 1849 W HASTINGS ST 4505 W FULTON ST 1849 W HASTINGS ST 1850 W LAKE ST 1845 W CARROLL AVE 1822 W WASHINGTON BLVD 131 N KEELER AVE 213 N PULASKI RD 3355 W LAKE ST | Owned by City | RS-3 RT-4 M1-1 RT-4 PMD 9 M1-2 PD 30 RT-4 RT-4 RT-4 RT-4 PD 30 RT-4 RT-5 PD 30 RT-4 RM-5 B3-3 RT-4 RM-5 B3-3 RT-4 RM-5 B3-3 RT-4 RM-5 B3-3 RT-4 RT-4 RT-4 RT-4 RT-4 RT-4 RT-4 RT-4 | 28 AUSTIN 28 AUSTIN 28 AUSTIN 28 AUSTIN 28 WEST GARFIELD PARK 28 AUSTIN 28 WEST GARFIELD PARK 28 AUSTIN 28 WEST GARFIELD PARK 28 EAST GARFIELD PARK 28 EAST GARFIELD PARK 28 WEST GARFIELD PARK 28 WEST GARFIELD PARK 28 WEST GARFIELD PARK 28 WEST GARFIELD PARK 28 MEST SIDE 28 NEAR WEST SIDE 28 NEAR WEST SIDE 28 NEAR WEST SIDE 28 NEAR WEST SIDE 28 SATS GARFIELD PARK 28 EAST GARFIELD PARK 28 WEST GARFIELD PARK 28 WEST GARFIELD PARK 28 WEST GARFIELD PARK 28 EAST G | Unverified Unverified Unverified Unverified Unverified Unverified Verified Verified Verified Verified Verified Verified Verified Unverified Verified Unverified Unverified Unverified Unverified Unverified Unverified | 4/23/1968 - 8/16/1999 - 2/26/1991 - 10/30/1980 - 7/10/1980 - 8/20/1975 |
| 16-09-316-006-0000 16-09-418-017-0000 16-10-30-400-0000 16-10-30-400-0000 16-10-309-001-00000 16-10-315-005-00000 16-10-315-005-00000 16-13-313-005-00000 16-15-213-033-00000 16-15-203-033-0000 16-15-203-033-00000 16-15-203-033-00000 16-15-203-033-00000 17-17-17-13-05-00000 17-17-17-13-05-00000 17-17-13-13-05-00000 17-17-13-13-05-00000 17-19-213-012-00000 16-13-310-000000000000000000000000000000 | 149 N LOTUS AVE 166 N LA CROSSE AVE 4604 W HURON ST 4502 W WASHINGTON BLVD 46458 W LAKE ST 4409 W LAKE ST 4409 W LAKE ST 4409 W JAKE ST 4404 W JACKSON BLVD 3049 W POLK ST 4012 W MONROE ST 4311 W GLADYS AVE 1251 W ADAMS ST 1411 W FILLMORE ST 1215 W POLK ST 1216 W POLK ST 1225 W HOLK ST 1225 W HOLK ST 1230 W MONROE ST 1303 W MONROE ST 1302 W HOSEVELT RD 122 S WHIPPLE ST 1300 W MONROE ST 1327 W HASTINGS ST 2844 W ROOSEVELT RD 122 S WHIPPLE ST 1307 W MODISON ST 1426 W MONROE ST 1421 W HASTINGS ST 1426 W MONROE ST 14308 W MADISON ST 1426 W MONROE ST 14308 W MADISON ST 1416 W LOWNOY ST 1326 W ADAMS ST 1127 S MOZART ST 1127 S MOZART ST 1127 S MOZART ST 1127 S MOZART ST 1128 W FLOTRINOY ST 1303 W FIFTH AVE 1353 W WADISON ST 1353 W WADISON ST 1353 W MADISON ST 1353 W WADISON ST 1353 W MADISON ST 1353 W MADISON ST 1353 W MADISON ST 1353 W WADISON ST 1369 W WASTINGS ST 1469 W WASTINGS ST 1470 W WASTINGS ST 1480 W LAKE ST 1481 W LEKER AVE 131 N PULASKI RD | Owned by City | RS-3 RT-4 M1-1 RT-4 PMD 9 M1-2 PD 30 RT-4 RT-4 RT-4 RT-4 RT-4 RM-5 PD 30 RT-4 RM-5 RT-4 RT-4 RT-4 RT-4 RT-4 RT-4 RT-4 RT-4 | 28 AUSTIN 28 AUSTIN 28 AUSTIN 28 AUSTIN 28 WEST GARFIELD PARK 28 AUSTIN 28 WEST GARFIELD PARK 28 AUSTIN 28 WEST GARFIELD PARK 28 AUSTIN 28 NEAR WEST SIDE 28 WEST GARFIELD PARK 28 EAST GARFIELD PARK 28 WEST GARFIELD PARK 28 WEST GARFIELD PARK 28 WEST GARFIELD PARK 28 MEST SIDE 28 NEAR WEST SIDE 28 NORTH LAWNDALE 28 EAST GARFIELD PARK 28 MEST GARFIELD PARK 28 EAST GARFIELD PARK 28 WEST GARFIELD PARK 28 WEST GARFIELD PARK 28 WEST GARFIELD PARK 28 EAST GARFIELD PARK 28 MEST GARFIELD PARK 28 EAST GARFIELD PARK 28 EAST GARFIELD PARK 28 WEST GARFIELD PARK 28 WEST GARFIELD PARK 28 WEST GARFIELD PARK 28 EAST GARFIELD PARK 28 WEST GARFIELD PARK 28 EAST GAR | Unverified Unverified Unverified Unverified Unverified Unverified Unverified Verified Verified Verified Verified Verified Verified Unverified | 4/23/1968 - 8/16/1999 - 2/26/1991 - 10/30/1980 - 7/10/1980 - 8/20/1975 |

| 16-11-411-059-0000 | 3350 W LAKE ST | Owned by City - | B3-3 | 28 EAST GARFIELD PARK | Unverified - | - |
|------------------------------------------|--------------------------------------------|------------------------------------|---------------|------------------------------------------------|--------------------------------------------|---------------------------|
| 16-11-411-061-0000 | 3346 W LAKE ST | Owned by City - | B3-3 | 28 EAST GARFIELD PARK | Unverified - | - |
| 16-10-403-039-0000 | 4000 W CARROLL AVE | Owned by City - | RS-3 | 28 WEST GARFIELD PARK | Unverified - | - |
| 16-09-402-008-0000 | 4852 W LAKE ST | Owned by City - | | 28 AUSTIN | Unverified - | - |
| 16-11-400-002-0000 | 345 N CENTRAL PARK AVE | Owned by City - Owned by City - | | 28 EAST GARFIELD PARK | Unverified - | - |
| 16-11-402-035-0000 16-11-404-025-0000 | 3234 W CARROLL AVE 3454 W FULTON BLVD | Owned by City - Owned by City - | M1-2 RT-4 | 28 EAST GARFIELD PARK 28 EAST GARFIELD PARK | Unverified - Unverified - | - |
| 16-11-404-040-0000 | 3414 W FULTON BLVD | Owned by City - | RT-4 | 28 EAST GARFIELD PARK | Unverified - | _ |
| 16-11-412-033-0000 | 3201 W LAKE ST | Owned by City - | C1-3 | 28 EAST GARFIELD PARK | Unverified - | _ |
| 16-11-305-022-0000 | 3942 W MAYPOLE AVE | Owned by City - | M1-2 | 28 WEST GARFIELD PARK | Unverified - | - |
| 16-16-205-043-0000 | 4920 W ADAMS ST | Owned by City - | RT-4 | 28 AUSTIN | Verified | 10/19/1979 - |
| 16-15-103-017-0000 | 4456 W MONROE ST | Owned by City - | RT-4 | 28 WEST GARFIELD PARK | Unverified - | - |
| 16-15-105-021-0000 | 4603 W MONROE ST | Owned by City - | RS-3 | 28 AUSTIN | Unverified - | = |
| 16-15-107-041-0000 | 4412 W WILCOX ST | Owned by City - | RT-4 | 28 WEST GARFIELD PARK | Unverified - | = |
| 16-15-110-004-0000 | 4525 W WILCOX ST | Owned by City - | RT-4 | 28 WEST GARFIELD PARK | Unverified - | - |
| 16-16-208-002-0000 | 4937 W ADAMS ST | Owned by City - | RT-4 | 28 AUSTIN | Unverified - | - |
| 16-10-420-037-0000 | 4122 W WASHINGTON BLVD | Owned by City - | RT-4 | 28 WEST GARFIELD PARK | Partially Verified | 5/12/1987 - |
| 16-10-421-007-0000 | 4045 W WEST END AVE | Owned by City - | RT-4 | 28 WEST GARFIELD PARK | Unverified - | - |
| 16-11-307-002-0000 | 209 N PULASKI RD | Owned by City - | B3-2 | 28 WEST GARFIELD PARK | Unverified - | = |
| 16-11-308-028-0000 | 3842 W WEST END AVE | Owned by City - | RM-5 | 28 WEST GARFIELD PARK | Partially Verified | 3/9/1982 - |
| 16-11-308-029-0000 | 3838 W WEST END AVE | Owned by City - | RM-5 | 28 WEST GARFIELD PARK | Partially Verified | 8/23/1977 - |
| 17-19-213-030-0000 | 1836 W 14TH ST | Owned by City - | | 28 NEAR WEST SIDE | Verified | 2/27/1979 - |
| 16-24-201-020-0000 16-10-407-012-0000 | 1210 S WASHTENAW AVE 4031 W CARROLL AVE | Owned by City - Owned by City - | C2-2 M1-2 | 28 NORTH LAWNDALE 28 WEST GARFIELD PARK | Unverified - Unverified - | - |
| 16-10-405-005-0000 | 4249 W CARROLL AVE | Owned by City - | RS-3 | 28 WEST GARFIELD PARK | Unverified - | - |
| 16-10-405-006-0000 | 4247 W CARROLL AVE | Owned by City - | RS-3 | 28 WEST GARFIELD PARK | Unverified - | |
| 16-24-209-011-0000 | 1313 S TALMAN AVE | Owned by City - | RT-4 | 28 NORTH LAWNDALE | Unverified - | _ |
| 16-14-202-034-0000 | 3334 W MONROE ST | Owned by City - | RM-5 | 28 EAST GARFIELD PARK | Verified | 3/1/1973 - |
| 16-09-313-035-0000 | 232 N LARAMIE AVE | Owned by City - | RS-3 | 28 AUSTIN | Verified | 4/1/1992 - |
| 16-09-231-035-0000 | 4854 W KINZIE ST | Owned by City - | | 28 AUSTIN | Unverified - | - |
| 16-13-418-018-0000 | 2601 W TAYLOR ST | Owned by City - | C3-2 | 28 NORTH LAWNDALE | Verified | 3/18/1999 - |
| 16-09-315-095-0000 | 155 N PINE AVE | Owned by City - | RS-3 | 28 AUSTIN | Unverified - | - |
| 16-09-419-013-0000 | 172 N CICERO AVE | Owned by City - | B3-2 | 28 AUSTIN | Unverified - | - |
| 16-09-419-014-0000 | 164 N CICERO AVE | Owned by City - | B3-2 | 28 AUSTIN | Unverified - | - |
| 16-10-102-007-0000 | 705 N CICERO AVE | Owned by City - | C1-1 | 28 AUSTIN | Unverified - | - |
| 16-10-102-008-0000 | 701 N CICERO AVE | Owned by City - | C1-1 | 28 AUSTIN | Unverified - | - |
| 16-10-103-010-0000 | 4635 W SUPERIOR ST | Owned by City - | M1-1 | 28 AUSTIN | Unverified - | - |
| 16-10-106-019-0000 | 4711 W ERIE ST | Owned by City - | RS-3 | 28 AUSTIN | Unverified - | - |
| 16-10-107-005-0000 | 4647 W ERIE ST | Owned by City - | | 28 AUSTIN | Unverified - | - |
| 16-13-114-001-0000 | 3065 W FIFTH AVE | Owned by City - | C1-2 | 28 EAST GARFIELD PARK | Unverified - | |
| 16-11-411-003-0000 | 3353 W WALNUT ST | Owned by City - | RT-4 | 28 EAST GARFIELD PARK | Verified | 9/7/1976 - |
| 16-15-215-002-0000 | 4055 W ADAMS ST | Owned by City - | RT-4 | 28 WEST GARFIELD PARK | Partially Verified | 3/11/1977 - |
| 16-13-213-001-0000 | 2659 W ADAMS ST | Owned by City - | RT-4 | 28 EAST GARFIELD PARK | Unverified - | - |
| 16-13-329-024-0000 | 1124 S FRANCISCO AVE | Owned by City - | RT-4 RT-4 | 28 NORTH LAWNDALE | Unverified - | - |
| 16-13-330-017-0000 16-13-326-003-0000 | 1140 S MOZART ST 1107 S ALBANY AVE | Owned by City - Owned by City - | RT-4 | 28 NORTH LAWNDALE 28 NORTH LAWNDALE | Unverified - Unverified - | |
| 17-20-116-009-0000 | 1421 S ASHLAND AVE | Owned by City - | | 28 NEAR WEST SIDE | Unverified - | _ |
| 16-13-107-016-0000 | 3133 W MONROE ST | Owned by City - | RM-5 | 28 EAST GARFIELD PARK | Unverified - | |
| 16-13-326-034-0000 | 1142 S WHIPPLE ST | Owned by City - | C1-3 | 28 NORTH LAWNDALE | Unverified - | - |
| 16-13-100-040-0000 | 3120 W MONROE ST | Owned by City - | RM-5 | 28 EAST GARFIELD PARK | Unverified - | - |
| 16-13-322-010-0000 | 2934 W FILLMORE ST | Owned by City - | RT-4 | 28 NORTH LAWNDALE | Unverified - | - |
| 16-13-322-024-0000 | 2900 W FILLMORE ST | Owned by City - | RT-4 | 28 NORTH LAWNDALE | Unverified - | - |
| 16-13-327-019-0000 | 1104 S SACRAMENTO BLVD | Owned by City - | RT-4 | 28 NORTH LAWNDALE | Unverified - | - |
| 16-13-412-010-0000 | 2745 W POLK ST | Owned by City - | RT-4 | 28 EAST GARFIELD PARK | Unverified - | = |
| 16-14-202-030-0000 | 3344 W MONROE ST | Owned by City - | RM-5 | 28 EAST GARFIELD PARK | Unverified - | - |
| 16-15-132-019-0000 | 521 S KILBOURN AVE | Owned by City - | M1-2 | 28 WEST GARFIELD PARK | Unverified - | - |
| 16-15-222-017-0000 | 4115 W GLADYS AVE | Owned by City - | RT-4 | 28 WEST GARFIELD PARK | Unverified - | - |
| 16-15-207-041-0000 | 4010 W WILCOX ST | Owned by City - | RT-4 | 28 WEST GARFIELD PARK | Unverified - | - |
| 16-13-331-001-0000 | 1101 S MOZART ST | Owned by City - | RT-4 | 28 NORTH LAWNDALE | Unverified - | - |
| 16-13-404-021-0000 | 721 S CALIFORNIA AVE | Owned by City - | B3-2 | 28 EAST GARFIELD PARK | Unverified - | - |
| 16-13-303-039-0000 | 2812 W FLOURNOY ST | Owned by City - | RT-4 | 28 EAST GARFIELD PARK | Unverified - | - |
| 16-15-123-012-0000 | 4503 W GLADYS AVE | Owned by City - | RT-4 | 28 WEST GARFIELD PARK | Unverified - | - |
| 16-14-200-010-0000 | 3525 W MADISON ST | Owned by City - | B3-3 RT-4 | 28 EAST GARFIELD PARK | Unverified - Unverified - | - |
| 16-15-218-040-0000 17-19-213-016-0000 | 4110 W GLADYS AVE 1817 W HASTINGS ST | Owned by City - Owned by City - | PD 30 | 28 WEST GARFIELD PARK 28 NEAR WEST SIDE | Verified - | 4/30/1970 - |
| 17-19-213-010-0000 | 1801 W HASTINGS ST | Owned by City - | PD 30 | 28 NEAR WEST SIDE | Verified | 12/12/1986 - |
| 16-16-213-002-0000 | 5093 W JACKSON BLVD | Owned by City - | RT-4 | 28 AUSTIN | Verified | 12/27/2016 - |
| 16-10-103-021-0000 | 4603 W SUPERIOR ST | Owned by City - | | 28 AUSTIN | Unverified - | 12/27/2010 |
| 16-13-322-002-0000 | 2956 W FILLMORE ST | Owned by City - | RT-4 | 28 NORTH LAWNDALE | Partially Verified | 6/8/1976 - |
| 16-13-101-006-0000 | 3027 W MADISON ST | Owned by City - | B3-3 | 28 EAST GARFIELD PARK | Unverified - | -, -, |
| 16-14-202-031-0000 | 3340 W MONROE ST | Owned by City - | RM-5 | 28 EAST GARFIELD PARK | Partially Verified | 3/1/1973 - |
| 16-15-205-043-0000 | 4202 W WILCOX ST | Owned by City - | RT-4 | 28 WEST GARFIELD PARK | Unverified - | - |
| 16-13-107-025-0000 | 3115 W MONROE ST | Owned by City - | RM-5 | 28 EAST GARFIELD PARK | Partially Verified | 8/14/1987 - |
| 16-15-206-023-0000 | 4101 W MONROE ST | Owned by City - | RT-4 | 28 WEST GARFIELD PARK | Partially Verified | 5/19/1999 - |
| 16-15-132-010-0000 | 4435 W CONGRESS PKWY | Owned by City - | RT-4 | 28 WEST GARFIELD PARK | Partially Verified | 1/24/1975 - |
| 16-15-201-035-0000 | 4212 W MONROE ST | Owned by City - | RT-4 | 28 WEST GARFIELD PARK | Unverified - | - |
| 16-10-104-002-0000 | 653 N CICERO AVE | Owned by City - | | 28 AUSTIN | Unverified - | - |
| 16-14-206-001-0000 | 3361 W MONROE ST | Owned by City - | RM-5 | 28 EAST GARFIELD PARK | Partially Verified | 3/17/1988 - |
| 16-13-107-051-0000 | 3102 W FIFTH AVE | Owned by City - | C1-3 | 28 EAST GARFIELD PARK | Partially Verified | 8/22/1977 - |
| 16-15-210-041-0000 | 4108 W ADAMS ST | Owned by City - | RT-4 | 28 WEST GARFIELD PARK | Unverified - | |
| 16-13-129-036-0000 16-15-220-044-0000 | 3124 W HARRISON ST 4334 W VAN BUREN ST | Owned by City - | B3-3 RT-4 | 28 EAST GARFIELD PARK 28 WEST GARFIELD PARK | Partially Verified | 6/30/1971 - 2/9/1977 - |
| 16-13-404-023-0000 | 725 S CALIFORNIA AVE | Owned by City - Owned by City - | B3-2 | 28 EAST GARFIELD PARK | Partially Verified Partially Verified | 4/23/1987 - |
| 16-09-411-020-0000 | 224 N LA CROSSE AVE | Owned by City - | RT-4 | 28 AUSTIN | Unverified - | 4/23/1987 |
| 16-09-313-022-0000 | 145 N LATROBE AVE | Owned by City - | RS-3 | 28 AUSTIN | Partially Verified - | |
| 16-13-129-025-0000 | 3154 W HARRISON ST | Owned by City - | C1-3 | 28 EAST GARFIELD PARK | Partially Verified | 6/30/1971 - |
| 16-09-323-035-0000 | 5250 W MADISON ST | Owned by City - | B3-2 | 28 AUSTIN | Partially Verified - | -,,,- |
| 17-19-205-023-0000 | 1230 S WOOD ST | Owned by City - | PD 30 | 28 NEAR WEST SIDE | Partially Verified - | - |
| 17-19-100-004-0000 | 2347 W ROOSEVELT RD | Owned by City - | C1-2 | 28 NEAR WEST SIDE | Unverified - | - |
| 16-10-322-008-0000 | 4439 W MAYPOLE AVE | Owned by City - | RT-4 | 28 WEST GARFIELD PARK | Unverified - | = |
| 16-13-327-035-0000 | 3018 W ROOSEVELT RD | Owned by City - | C1-3 | 28 NORTH LAWNDALE | Partially Verified | 5/8/1973 - |
| 16-15-216-019-0000 | 4307 W JACKSON BLVD | Owned by City - | RT-4 | 28 WEST GARFIELD PARK | Partially Verified | 4/10/1980 - |
| 16-13-129-048-0000 | 3156 W HARRISON ST | Owned by City - | | 28 EAST GARFIELD PARK | Partially Verified | 6/30/1971 - |
| 16-14-228-023-0000 | 3256 W CONGRESS PKWY | Owned by City - | RM-5 | 28 EAST GARFIELD PARK | Unverified - | = |
| 16-13-129-046-0000 | 3158 W HARRISON ST | Owned by City - | C1-3 | 28 EAST GARFIELD PARK | Partially Verified | 6/30/1971 - |
| 16-15-215-036-0000 | 4026 W JACKSON BLVD | Owned by City - | RT-4 | 28 WEST GARFIELD PARK | Partially Verified | 11/14/1989 - |
| 16-15-120-009-0000 | 4437 W JACKSON BLVD | Owned by City - | RT-4 | 28 WEST GARFIELD PARK | Partially Verified | 12/23/1987 - |
| 16-14-113-012-0000 | 3852 W CONGRESS PKWY | Owned by City - | RM-5 RT-4 | 28 WEST GARFIELD PARK 28 EAST GARFIELD PARK | Partially Verified Partially Verified | 6/8/1987 - |
| 16-13-404-006-0000 | | | | | | 3/28/1978 - |
| 17-10-205-042 0000 | 2743 W FLOURNOY ST | Owned by City - | | | | ., ., . |
| 17-19-205-042-0000 16-15-222-005-0000 | 1822 W 13TH ST 4147 W GLADYS AVE | Owned by City - Owned by City - | PD 30 RT-4 | 28 NEAR WEST SIDE 28 WEST GARFIELD PARK | Partially Verified - Partially Verified | 3/6/1986 - |

| 6-09-315-006-0000 | 143 N PINE AVE | Owned by City - | RT-4 | 28 AUSTIN | Unverified - | - |
|---------------------------------------------------------------------------------------------|------------------------------------------|------------------------------------|----------------|------------------------------------------------|----------------------------------------------------------------|-------------------------------------------|
| 6-09-411-021-0000 | 222 N LA CROSSE AVE | Owned by City - | RT-4 | 28 AUSTIN | Unverified - | - |
| 6-13-315-048-0000 | 820 S CALIFORNIA AVE | Owned by City - | B3-2 | 28 EAST GARFIELD PARK | Partially Verified | 7/31/1978 - |
| 6-13-129-030-0000 6-09-317-010-0000 | 3140 W HARRISON ST | Owned by City - | B3-3 | 28 EAST GARFIELD PARK 28 AUSTIN | Partially Verified | 6/30/1971 - |
| 5-15-215-032-0000 | 127 N LONG AVE 4038 W JACKSON BLVD | Owned by City - Owned by City - | RS-3 RT-4 | 28 WEST GARFIELD PARK | Unverified - Unverified - | - |
| 5-13-129-041-0000 | 3110 W HARRISON ST | Owned by City - | B3-3 | 28 EAST GARFIELD PARK | Partially Verified | 6/30/1971 - |
| -13-400-028-0000 | 2705 W HARRISON ST | Owned by City - | M1-2 | 28 EAST GARFIELD PARK | Partially Verified | 11/14/1989 - |
| 5-15-200-009-0000 | 4329 W MADISON ST | Owned by City - | B3-2 | 28 WEST GARFIELD PARK | Unverified - | |
| -15-110-025-0000 | 4500 W ADAMS ST | Owned by City - | RT-4 | 28 WEST GARFIELD PARK | Unverified - | - |
| -15-216-020-0000 | 4303 W JACKSON BLVD | Owned by City - | RT-4 | 28 WEST GARFIELD PARK | Unverified - | - |
| -14-106-004-0000 | 3947 W ADAMS ST | Owned by City - | RM-5 | 28 WEST GARFIELD PARK | Partially Verified | 4/20/1976 - |
| -13-404-028-0000 | 2736 W LEXINGTON ST | Owned by City - | RT-4 | 28 EAST GARFIELD PARK | Partially Verified | 2/26/1973 - |
| -14-120-009-0000 | 3611 W FIFTH AVE | Owned by City - | RS-3 | 28 EAST GARFIELD PARK | Unverified - | |
| -13-315-043-0000 | 808 S CALIFORNIA AVE | Owned by City - | B3-2 | 28 EAST GARFIELD PARK | Partially Verified | 7/30/1979 - |
| -13-408-010-0000 -13-114-007-0000 | 2745 W LEXINGTON ST 3051 W FIFTH AVE | Owned by City - Owned by City - | RT-4 C1-2 | 28 EAST GARFIELD PARK 28 EAST GARFIELD PARK | Partially Verified Partially Verified | 7/21/1980 - 11/9/1989 - |
| -14-228-021-0000 | 3260 W CONGRESS PKWY | Owned by City - | RM-5 | 28 EAST GARFIELD PARK | Partially Verified | 1/6/1990 - |
| -10-326-041-0000 | 4500 W WASHINGTON BLVD | Owned by City - | RT-4 | 28 WEST GARFIELD PARK | Partially Verified - | 1/0/1550 |
| -14-106-010-0000 | 3955 W ADAMS ST | Owned by City - | B3-2 | 28 WEST GARFIELD PARK | Partially Verified | 6/7/1979 - |
| -13-101-005-0000 | 3029 W MADISON ST | Owned by City - | B3-3 | 28 EAST GARFIELD PARK | Unverified - | - |
| -15-210-006-0000 | 4143 W WILCOX ST | Owned by City - | RT-4 | 28 WEST GARFIELD PARK | Unverified - | = |
| -15-219-023-0000 | 4052 W GLADYS AVE | Owned by City - | RT-4 | 28 WEST GARFIELD PARK | Partially Verified | 12/2/1974 - |
| -14-227-031-0000 | 3340 W CONGRESS PKWY | Owned by City - | RM-5 | 28 EAST GARFIELD PARK | Unverified - | - |
| -15-210-001-0000 | 4159 W WILCOX ST | Owned by City - | RT-4 | 28 WEST GARFIELD PARK | Unverified - | |
| -15-101-034-0000 | 4657 W MADISON ST | Owned by City - | B1-2 | 28 AUSTIN | Partially Verified | 5/24/1972 - |
| -13-129-049-0000 | 3150 W HARRISON ST | Owned by City - | C1-3 | 28 EAST GARFIELD PARK | Partially Verified | 6/30/1971 - |
| 15-207-023-0000 | 4001 W MONROE ST | Owned by City - | B3-2 | 28 WEST GARFIELD PARK 28 EAST GARFIELD PARK | Unverified - | 2/1/1072 |
| 13-113-028-0000 10-103-022-0000 | 210 S ALBANY AVE 4605 W SUPERIOR ST | Owned by City - Owned by City - | RT-4 M1-1 | 28 EAST GARFIELD PARK 28 AUSTIN | Partially Verified Unverified - | 3/1/1973 - |
| -10-103-022-0000 | 218 N KOLIN AVE | Owned by City - | RT-4 | 28 WEST GARFIELD PARK | Unverified - | - |
| -13-217-037-0000 | 2608 W GLADYS AVE | Owned by City - | M1-3 | 28 EAST GARFIELD PARK | Partially Verified | 6/25/1973 - |
| 09-408-018-0000 | 205 N LECLAIRE AVE | Owned by City - | RS-3 | 28 AUSTIN | Partially Verified - | -, -, |
| 15-128-015-0000 | 4522 W CONGRESS PKWY | Owned by City - | RT-4 | 28 WEST GARFIELD PARK | Unverified - | - |
| -13-129-028-0000 | 3146 W HARRISON ST | Owned by City - | B3-3 | 28 EAST GARFIELD PARK | Partially Verified | 6/30/1971 - |
| -15-223-006-0000 | 4043 W GLADYS AVE | Owned by City - | RT-4 | 28 WEST GARFIELD PARK | Unverified - | - |
| -13-107-043-0000 | 3120 W FIFTH AVE | Owned by City - | C1-3 | 28 EAST GARFIELD PARK | Partially Verified | 4/15/1976 - |
| -09-315-022-0000 | 148 N LOTUS AVE | Owned by City - | RS-3 | 28 AUSTIN | Unverified - | |
| -13-120-032-0000 | 3024 W VAN BUREN ST | Owned by City - | C1-3 | 28 EAST GARFIELD PARK | Partially Verified | 5/2/1978 - |
| -13-102-025-0000 | 16 S SACRAMENTO BLVD | Owned by City - | RT-4 | 28 EAST GARFIELD PARK | Partially Verified | 11/9/1989 - |
| -13-309-037-0000 -13-315-042-0000 | 3026 W POLK ST 804 S CALIFORNIA AVE | Owned by City - Owned by City - | RT-4 B3-2 | 28 EAST GARFIELD PARK 28 EAST GARFIELD PARK | Partially Verified Partially Verified | 10/17/1973 - 8/16/1972 - |
| -13-315-042-0000 -13-327-036-0000 | 3020 W ROOSEVELT RD | Owned by City - | C1-3 | 28 NORTH LAWNDALE | Partially Verified | 10/4/1972 - |
| 24-209-025-0000 | 1343 S TALMAN AVE | Owned by City - | RT-4 | 28 NORTH LAWNDALE | Partially Verified - | 10/4/15/2 - |
| 15-226-015-0000 | 4121 W VAN BUREN ST | Owned by City - | RT-4 | 28 WEST GARFIELD PARK | Partially Verified | 1/21/1970 - |
| -15-109-002-0000 | 217 S KILPATRICK AVE | Owned by City - | RS-3 | 28 AUSTIN | Partially Verified | 9/17/1986 - |
| 10-103-017-0000 | 4613 W SUPERIOR ST | Owned by City - | M1-1 | 28 AUSTIN | Unverified - | |
| -15-218-038-0000 | 4116 W GLADYS AVE | Owned by City - | RT-4 | 28 WEST GARFIELD PARK | Partially Verified | 7/9/2018 - |
| -15-206-040-0000 | 4114 W WILCOX ST | Owned by City - | RT-4 | 28 WEST GARFIELD PARK | Partially Verified | 10/11/1982 - |
| -24-205-045-0000 | 2427 W WASHBURNE AVE | Owned by City - | PMD 7 | 28 NEAR WEST SIDE | Partially Verified - | - |
| -13-315-001-0000 | 2859 W POLK ST | Owned by City - | RT-4 | 28 EAST GARFIELD PARK | Partially Verified | 1/20/1982 - |
| -15-131-018-0000 | 510 S KILBOURN AVE | Owned by City - | RT-4 | 28 WEST GARFIELD PARK | Partially Verified | 3/19/1987 - |
| 15-120-012-0000 | 4429 W JACKSON BLVD | Owned by City - | RT-4 | 28 WEST GARFIELD PARK | Partially Verified | 9/13/1979 - |
| -14-216-008-0000 | 3550 W VAN BUREN ST | Owned by City - | B3-3 | 28 EAST GARFIELD PARK | Partially Verified | 10/25/1979 - |
| -15-205-001-0000 -14-110-020-0000 | 4259 W MONROE ST 347 S PULASKI RD | Owned by City - Owned by City - | RT-4 B3-2 | 28 WEST GARFIELD PARK 28 WEST GARFIELD PARK | Partially Verified Unverified - | 1/20/1982 - |
| -15-216-035-0000 | 4324 W GLADYS AVE | Owned by City - | RT-4 | 28 WEST GARFIELD PARK | Partially Verified | 9/26/1973 - |
| -14-215-009-0000 | 3425 W FIFTH AVE | Owned by City - | B3-3 | 28 EAST GARFIELD PARK | Partially Verified | 6/4/1997 - |
| 13-408-013-0000 | 2737 W LEXINGTON ST | Owned by City - | RT-4 | 28 EAST GARFIELD PARK | Partially Verified | 3/9/1982 - |
| -15-219-031-0000 | 4032 W GLADYS AVE | Owned by City - | RT-4 | 28 WEST GARFIELD PARK | Partially Verified | 8/16/1969 - |
| -10-102-002-0000 | 721 N CICERO AVE | Owned by City - | C1-1 | 28 AUSTIN | Unverified - | - |
| 13-102-028-0000 | 22 S SACRAMENTO BLVD | Owned by City - | RT-4 | 28 EAST GARFIELD PARK | Partially Verified | 9/6/1968 - |
| -09-313-002-0000 | 229 N LATROBE AVE | Owned by City - | RS-3 | 28 AUSTIN | Unverified - | - |
| -13-129-027-0000 | 3148 W HARRISON ST | Owned by City - | B3-3 | 28 EAST GARFIELD PARK | Partially Verified | 6/30/1971 - |
| -16-211-021-0000 | 236 S CICERO AVE | Owned by City - | B3-2 | 28 AUSTIN | Unverified - | - |
| 13-305-023-0000 | 716 S SACRAMENTO BLVD | Owned by City - | RT-4 | 28 EAST GARFIELD PARK | Partially Verified | 1/29/1975 - |
| 13-302-028-0000 | 2922 W FLOURNOY ST | Owned by City - | RT-4 | 28 EAST GARFIELD PARK | Partially Verified | 7/27/1973 - |
| 13-107-019-0000 10-422-020-0000 | 3127 W MONROE ST 4312 W MADISON ST | Owned by City - Owned by City - | RM-5 B3-2 | 28 EAST GARFIELD PARK 28 WEST GARFIELD PARK | Partially Verified Unverified - | 10/24/1972 - |
| 10-422-020-0000 20-100-011-0000 | 1523 W ROOSEVELT RD | Owned by City - Owned by City - | B3-2 PD 896 | 28 WEST GARFIELD PARK 28 NEAR WEST SIDE | Partially Verified - | - |
| 13-323-026-0000 | 2840 W FILLMORE ST | Owned by City - | PD 896 RT-4 | 28 NORTH LAWNDALE | Partially Verified - | - |
| 13-129-031-0000 | 3138 W HARRISON ST | Owned by City - | B3-3 | 28 EAST GARFIELD PARK | Partially Verified | 6/30/1971 - |
| 16-205-024-0000 | 4835 W MONROE ST | Owned by City - | RS-3 | 28 AUSTIN | Unverified - | |
| 10-310-014-0000 | 4516 W FULTON ST | Owned by City - | M1-2 | 28 WEST GARFIELD PARK | Unverified - | = |
| 15-131-028-0000 | 4514 W HARRISON ST | Owned by City - | M1-2 | 28 WEST GARFIELD PARK | Partially Verified | 3/10/1978 - |
| 14-107-014-0000 | 3854 W JACKSON BLVD | Owned by City - | RM-5 | 28 WEST GARFIELD PARK | Partially Verified | 11/9/1989 - |
| 13-224-028-0000 | 2642 W VAN BUREN ST | Owned by City - | M1-3 | 28 EAST GARFIELD PARK | Partially Verified | 4/9/1975 - |
| 15-220-015-0000 | 4319 W GLADYS AVE | Owned by City - | RT-4 | 28 WEST GARFIELD PARK | Unverified - | = |
| 13-306-026-0000 | 2913 W FLOURNOY ST | Owned by City - | RT-4 | 28 EAST GARFIELD PARK | Partially Verified | 3/1/1973 - |
| 15-219-015-0000 | 4019 W JACKSON BLVD | Owned by City - | RT-4 | 28 WEST GARFIELD PARK | Partially Verified | 4/27/1975 - |
| 15-100-019-0000 10-102-031-0000 | 4752 W MONROE ST 4714 W HURON ST | Owned by City - Owned by City - | B3-2 RS-3 | 28 AUSTIN 28 AUSTIN | Partially Verified Unverified - | 4/22/2002 - |
| 13-107-048-0000 | 3108 W FIFTH AVE | Owned by City - | KS-3 C1-3 | 28 EAST GARFIELD PARK | Partially Verified | 2/17/1970 - |
| 10-310-016-0000 | 4510 W FULTON ST | Owned by City - | RT-4 | 28 WEST GARFIELD PARK | Partially Verified - | |
| 15-225-005-0000 | 4249 W VAN BUREN ST | Owned by City - | RT-4 | 28 WEST GARFIELD PARK | Unverified - | - |
| 13-307-010-0000 | 2835 W FLOURNOY ST | Owned by City - | RT-4 | 28 EAST GARFIELD PARK | Partially Verified | 9/13/1977 - |
| 13-101-024-0000 | 18 S WHIPPLE ST | Owned by City - | RT-4 | 28 EAST GARFIELD PARK | Partially Verified | 3/6/1986 - |
| 13-101-016-0000 | 33 S ALBANY AVE | Owned by City - | RT-4 | 28 EAST GARFIELD PARK | Partially Verified | 7/14/1975 - |
| 13-306-027-0000 | 2911 W FLOURNOY ST | Owned by City - | RT-4 | 28 EAST GARFIELD PARK | Partially Verified | 6/11/1980 - |
| 20-108-005-0000 | 1311 S ASHLAND AVE | Owned by City - | PD 896 | 28 NEAR WEST SIDE | Partially Verified - | |
| 15-206-007-0000 | 4143 W MONROE ST | Owned by City - | RT-4 | 28 WEST GARFIELD PARK | Partially Verified | 6/7/1976 - |
| 13-306-024-0000 | 2929 W FLOURNOY ST | Owned by City - | RT-4 | 28 EAST GARFIELD PARK | Partially Verified | 1/27/1976 - |
| 10-102-015-0000 | 4721 W SUPERIOR ST | Owned by City - | RS-3 | 28 AUSTIN | Unverified - | - |
| | 1326 S HEATH AVE | Owned by City - | RS-3 RT-4 | 28 NEAR WEST SIDE | Partially Verified - | - 3/18/1981 - |
| 19-109-026-0000 | 4055 W MONROE ST | Owned by City - Owned by City - | R1-4 B3-2 | 28 WEST GARFIELD PARK 28 EAST GARFIELD PARK | Partially Verified Partially Verified | 3/18/1981 - 7/21/1980 - |
| 19-109-026-0000 15-207-001-0000 | | | B3-2 RT-4 | 28 WEST GARFIELD PARK | Partially Verified | 7/21/1980 - 8/22/1977 - |
| -19-109-026-0000 -15-207-001-0000 -13-315-047-0000 | 818 S CALIFORNIA AVE 4102 W WILCOX ST | Owned by City | | | rardany vermeu | 0/22/13// |
| .19-109-026-0000 .15-207-001-0000 .13-315-047-0000 .15-206-045-0000 | 4102 W WILCOX ST | Owned by City - Owned by City - | | | Partially Verified | 6/7/1076 - |
| 19-109-026-0000 15-207-001-0000 13-315-047-0000 15-206-045-0000 13-326-012-0000 | 4102 W WILCOX ST 1131 S ALBANY AVE | Owned by City - | RT-4 | 28 NORTH LAWNDALE | Partially Verified Partially Verified | 6/7/1976 - 7/31/1978 - |
| 19-109-026-0000 15-207-001-0000 13-315-047-0000 | 4102 W WILCOX ST | | | | Partially Verified Partially Verified Partially Verified | 6/7/1976 - 7/31/1978 - 11/14/1989 - |

| 16-15-222-035-0000 | 4126 W VAN BUREN ST | Owned by City - | RT-4 | 28 WEST GARFIELD PARK | Partially Verified | 6/30/1972 - |
|--------------------------------------------------------------------------------------------------------------------------------------------------------------------------------------------------------------------------------------------------------------------------------------------------------------------------------------------------------------------------------------------------------------------------------------------------------------------------------------------------------------------------------------------------------------------------------------------------------------------------------------------------------|---------------------------------------------------------------------------------------------------------------------------------------------------------------------------------------------------------------------------------------------------------------------------------------------------------------------------------------------------------------------------------------------------------------------------------------------------------------------------------------------------------------------------------------------------------------------------------------------------------------------------------------------------------------------|-----------------------------------------------------------------------------------------------------------------------------------------------------------------------------------------------------------------------------------------------------------------------------------------------------------------------------------------------------------------------------------------------------------------------------------------------------------------------------------------------------------------------------------------------------------------------------------------------------------------------------------------------------------------------------------------------------------------------------------------------------------------------------------------------------------------------------------------------------------------------------------------------------|-----------------------------------------------------------------------------------------------------------------------------------------------------------------------------------------------------------------------------------------------------------------------------------------|--------------------------------------------------------------------------------------------------------------------------------------------------------------------------------------------------------------------------------------------------------------------------------------------------------------------------------------------------------------------------------------------------------------------------------------------------------------------------------------------------------------------------------------------------------------------------------------------------------------------------------------------------------------------------------------------------------------------------------------------------------------------------------------------------------------------------------------------------------------------------------------------------------------------------------------------------------------------------------------------------------------------------------------------------------------------------------------------------------------------------------------------------------------------------------------------------------------------------------------------------------------------------------------------------------------------------------------------------------------------------------------------------------------------------------------------------------------------------------------------------------------------------------------------------------------------------------------------------------------------------------------------------------------------------------------------------------------------------------------------------------------------------------------------------------------------------------------------------------------------------------------------------------------------------------------------------------------------------------------------------------------------------------------------------------------------------------------------------------------------------------|-------------------------------------------------------------------------------------------------------------------------------------------------------------------------------------------------------------------------------------------------------------------------------------------------------------------------------------------------------------------------------------------------------------------------------------------------------------------------------------------------------------------------------------------------------------------------------------------------------------------------------------------------------------------------------------------------------------------------------------------------------------------------------------------------------------------------------------|--------------------------------------------------------------------------------------------------------------------------------------------------------------------------------|
| 16-14-216-017-0000 | 3511 W FIFTH AVE | Owned by City - | B3-3 | 28 EAST GARFIELD PARK | Partially Verified | 4/12/1976 - |
| 16-13-307-041-0000 | 2816 W LEXINGTON ST | Owned by City - | RT-4 | 28 EAST GARFIELD PARK | Partially Verified | 9/5/1979 - |
| 16-14-106-013-0000 | 3950 W JACKSON BLVD | Owned by City - | RM-5 | 28 WEST GARFIELD PARK | Partially Verified | 2/1/1982 - |
| 16-13-114-023-0000 | 130 S WHIPPLE ST | Owned by City - | RT-4 | 28 EAST GARFIELD PARK | Partially Verified | 9/26/1969 - |
| 16-13-330-023-0000 | 2848 W ROOSEVELT RD | Owned by City - | C1-3 | 28 NORTH LAWNDALE | Partially Verified | 10/14/1986 - |
| 16-14-110-002-0000 | 3949 W GLADYS AVE | Owned by City - | RM-5 | 28 WEST GARFIELD PARK | Partially Verified | 7/27/1973 - |
| 16-10-412-018-0000 | 216 N KOLIN AVE | Owned by City - | RT-4 | 28 WEST GARFIELD PARK | Unverified - | - |
| 16-15-111-024-0000 | 4456 W ADAMS ST | Owned by City - | RT-4 | 28 WEST GARFIELD PARK | Partially Verified | 6/30/1976 - |
| 16-10-330-007-0000 | 4533 W WASHINGTON BLVD | Owned by City - | RT-4 | 28 WEST GARFIELD PARK | Partially Verified - | - |
| 16-09-229-036-0000 | 444 N CICERO AVE | Owned by City - | C1-1 | 28 AUSTIN | Unverified - | - |
| 16-15-222-004-0000 | 4149 W GLADYS AVE | Owned by City - | RT-4 | 28 WEST GARFIELD PARK | Partially Verified | 9/20/1973 - |
| 16-10-316-016-0000 | 4501 W FULTON ST | Owned by City - | M1-2 | 28 WEST GARFIELD PARK | Unverified - | - |
| 16-15-223-016-0000 | 4019 W GLADYS AVE | Owned by City - | RT-4 | 28 WEST GARFIELD PARK | Partially Verified | 5/27/1975 - |
| 16-15-207-005-0000 | 4045 W MONROE ST | Owned by City - | RT-4 | 28 WEST GARFIELD PARK | Unverified - | - |
| 16-13-129-026-0000 | 3150 W HARRISON ST | Owned by City - | C1-3 | 28 EAST GARFIELD PARK | Partially Verified | 6/30/1971 - |
| 16-14-201-001-0000 | 3453 W MADISON ST | Owned by City - | C1-3 | 28 EAST GARFIELD PARK | Partially Verified | 8/28/1972 - |
| 16-10-315-002-0000 | 4654 W MAYPOLE AVE | Owned by City - | M1-2 | 28 AUSTIN | Unverified - | -,, |
| 16-24-209-024-0000 | 1341 S TALMAN AVE | Owned by City - | RT-4 | 28 NORTH LAWNDALE | Partially Verified - | |
| 16-15-127-009-0000 | 410 S KOLMAR AVE | Owned by City - | M1-2 | 28 AUSTIN | Partially Verified | 9/2/1986 - |
| | | | C1-3 | 28 EAST GARFIELD PARK | | |
| 16-13-107-057-0000 | 3068 W FIFTH AVE 4258 W VAN BUREN ST | Owned by City - Owned by City - | RT-4 | 28 WEST GARFIELD PARK | Partially Verified Unverified - | 4/10/1975 - |
| 16-15-221-022-0000 | | | | | | 6/20/4074 |
| 16-13-129-032-0000 | 3134 W HARRISON ST | Owned by City - | B3-3 | 28 EAST GARFIELD PARK | Partially Verified | 6/30/1971 - |
| 16-10-301-005-0000 | 4746 W LAKE ST | Owned by City - | PMD 9 | 28 AUSTIN | Partially Verified - | |
| 16-13-107-041-0000 | 3124 W FIFTH AVE | Owned by City - | C1-3 | 28 EAST GARFIELD PARK | Partially Verified | 8/23/1977 - |
| 16-15-210-004-0000 | 4151 W WILCOX ST | Owned by City - | RT-4 | 28 WEST GARFIELD PARK | Unverified - | - |
| 16-15-223-040-0000 | 4010 W VAN BUREN ST | Owned by City - | RT-4 | 28 WEST GARFIELD PARK | Partially Verified | 6/12/1975 - |
| 16-10-408-013-0000 | 4350 W MAYPOLE AVE | Owned by City - | RT-4 | 28 WEST GARFIELD PARK | Unverified - | - |
| 16-15-224-027-0000 | 4342 W CONGRESS PKWY | Owned by City - | RT-4 | 28 WEST GARFIELD PARK | Unverified - | - |
| 16-15-218-034-0000 | 4124 W GLADYS AVE | Owned by City - | RT-4 | 28 WEST GARFIELD PARK | Partially Verified | 10/12/1982 - |
| 16-13-327-011-0000 | 1127 S WHIPPLE ST | Owned by City - | RT-4 | 28 NORTH LAWNDALE | Partially Verified | 10/22/1974 - |
| 16-15-223-005-0000 | 4047 W GLADYS AVE | Owned by City - | RT-4 | 28 WEST GARFIELD PARK | Unverified - | - |
| 16-15-227-016-0000 | 4021 W VAN BUREN ST | Owned by City - | RT-4 | 28 WEST GARFIELD PARK | Partially Verified | 5/26/1977 - |
| 16-15-222-047-0000 | 4158 W VAN BUREN ST | Owned by City - | RT-4 | 28 WEST GARFIELD PARK | Partially Verified | 11/9/1989 - |
| 16-13-326-025-0000 | 1120 S WHIPPLE ST | Owned by City - | RT-4 | 28 NORTH LAWNDALE | Partially Verified | 3/1/1973 - |
| 16-15-218-009-0000 | 4135 W JACKSON BLVD | Owned by City - | RT-4 | 28 WEST GARFIELD PARK | Partially Verified | 7/30/1979 - |
| 16-14-219-009-0000 | 319 S HOMAN AVE | Owned by City - | RM-5 | 28 EAST GARFIELD PARK | Partially Verified | 9/27/1971 - |
| 16-14-105-002-0000 | 3849 W WILCOX ST | Owned by City - | RM-5 | 28 WEST GARFIELD PARK | Partially Verified | 9/13/1979 - |
| | | | | | , | |
| 16-13-302-013-0000 | 2919 W HARRISON ST | Owned by City - | C1-2 | 28 EAST GARFIELD PARK | Partially Verified | 5/21/1985 - |
| 16-24-209-021-0000 | 1337 S TALMAN AVE | Owned by City - | RT-4 | 28 NORTH LAWNDALE | Partially Verified - | - |
| 16-14-112-005-0000 | 3941 W VAN BUREN ST | Owned by City - | RM-5 | 28 WEST GARFIELD PARK | Unverified - | - |
| 16-10-106-012-0000 | 4729 W ERIE ST | Owned by City - | RS-3 | 28 AUSTIN | Unverified - | - |
| 16-15-219-010-0000 | 4031 W JACKSON BLVD | Owned by City - | RT-4 | 28 WEST GARFIELD PARK | Unverified - | - |
| 16-13-113-011-0000 | 3101 W FIFTH AVE | Owned by City - | C1-3 | 28 EAST GARFIELD PARK | Partially Verified | 10/27/1976 - |
| 16-13-326-031-0000 | 1136 S WHIPPLE ST | Owned by City - | RT-4 | 28 NORTH LAWNDALE | Partially Verified | 3/1/1973 - |
| 16-13-112-026-0000 | 3142 W JACKSON BLVD | Owned by City - | RM-5 | 28 EAST GARFIELD PARK | Partially Verified | 7/21/1980 - |
| 16-15-100-017-0000 | 27 S CICERO AVE | Owned by City - | B3-2 | 28 AUSTIN | Partially Verified | 3/15/1991 - |
| 16-10-323-023-0000 | 218 N KOSTNER AVE | Owned by City - | RT-4 | 28 WEST GARFIELD PARK | Partially Verified - | - |
| 16-13-408-009-0000 | 755 S CALIFORNIA AVE | Owned by City - | B3-2 | 28 EAST GARFIELD PARK | Partially Verified | 10/22/1973 - |
| 16-10-102-012-0000 | 4729 W SUPERIOR ST | Owned by City - | RS-3 | 28 AUSTIN | Unverified - | -, , |
| 16-14-106-024-0000 | 3920 W JACKSON BLVD | Owned by City - | RM-5 | 28 WEST GARFIELD PARK | Partially Verified | 9/29/1981 - |
| 17-19-109-012-0000 | 1327 S CLAREMONT AVE | Owned by City - | RS-3 | 28 NEAR WEST SIDE | Partially Verified - | 3/23/1301 |
| 16-09-323-034-0000 | 5248 W MADISON ST | Owned by City - | B3-2 | 28 AUSTIN | Partially Verified - | |
| | | | RS-3 | | | - |
| 16-10-106-014-0000 | 4723 W ERIE ST | | | 28 AUSTIN | Unverified - | |
| 16-14-105-025-0000 | 3824 W ADAMS ST | Owned by City - | RM-5 | 28 WEST GARFIELD PARK | Partially Verified | 11/9/1990 - |
| 16-14-200-011-0000 | 3517 W MADISON ST | Owned by City - | B3-3 | 28 EAST GARFIELD PARK | Unverified - | |
| 16-14-216-029-0000 | 3524 W VAN BUREN ST | Owned by City - | RM-5 | 28 EAST GARFIELD PARK | Partially Verified | 7/11/1979 - |
| 16-15-220-032-0000 | 4330 W VAN BUREN ST | Owned by City - | RT-4 | 28 WEST GARFIELD PARK | Unverified - | - |
| 16-13-129-034-0000 | 3130 W HARRISON ST | Owned by City - | B3-3 | 28 EAST GARFIELD PARK | Partially Verified | 6/30/1971 - |
| 16-15-205-046-0000 | 4201 W MONROE ST | Owned by City - | RT-4 | 28 WEST GARFIELD PARK | Unverified - | - |
| 16-13-327-001-0000 | 1101 S WHIPPLE ST | Owned by City - | RT-4 | 28 NORTH LAWNDALE | Partially Verified | 4/1/1969 - |
| 16-15-106-024-0000 | 4538 W WILCOX ST | Owned by City - | M1-2 | 28 WEST GARFIELD PARK | Unverified - | - |
| 16-09-403-004-0000 | 333 N LARAMIE AVE | Owned by City - | C1-3 | 28 AUSTIN | Unverified - | - |
| 16-09-424-003-0000 | 4849 W WEST END AVE | Owned by City - | RT-4 | 28 AUSTIN | Unverified - | - |
| 16-13-311-044-0000 | 758 S CALIFORNIA AVE | Owned by City - | B3-2 | 28 EAST GARFIELD PARK | Partially Verified | 7/27/1973 - |
| 16-13-107-015-0000 | 3135 W MONROE ST | Owned by City - | RM-5 | 28 EAST GARFIELD PARK | Partially Verified | 2/28/1978 - |
| 16-14-216-013-0000 | 3525 W FIFTH AVE | Owned by City - | B3-3 | 28 EAST GARFIELD PARK | Partially Verified | 4/29/1969 - |
| 16-15-218-035-0000 | 4122 W GLADYS AVE | Owned by City - | RT-4 | 28 WEST GARFIELD PARK | Partially Verified | 3/24/1982 - |
| 16-13-306-017-0000 | 2941 W FLOURNOY ST | Owned by City - | RT-4 | LO WEST GAMMIELD TANK | Partially Verified | 9/16/1987 - |
| 16-13-107-056-0000 | 3070 W FIFTH AVE | , , | | 28 EAST GARFIELD DARK | | |
| | | | C1 2 | 28 EAST GARFIELD PARK | | |
| | | Owned by City - | C1-3 RT-4 | 28 EAST GARFIELD PARK | Partially Verified | 4/10/1975 - |
| 16-15-206-006-0000 | 4145 W MONROE ST | Owned by City - | RT-4 | 28 EAST GARFIELD PARK 28 WEST GARFIELD PARK | Partially Verified Partially Verified | 4/10/1975 - 1/9/1987 - |
| 16-15-217-014-0000 | 4145 W MONROE ST 4223 W JACKSON BLVD | Owned by City - Owned by City - | RT-4 RT-4 | 28 EAST GARFIELD PARK 28 WEST GARFIELD PARK 28 WEST GARFIELD PARK | Partially Verified Partially Verified Partially Verified | 4/10/1975 - 1/9/1987 - 12/29/1975 - |
| 16-15-217-014-0000 16-15-214-013-0000 | 4145 W MONROE ST 4223 W JACKSON BLVD 4127 W ADAMS ST | Owned by City - Owned by City - Owned by City - | RT-4 RT-4 RT-4 | 28 EAST GARFIELD PARK 28 WEST GARFIELD PARK 28 WEST GARFIELD PARK 28 WEST GARFIELD PARK | Partially Verified Partially Verified Partially Verified Partially Verified | 4/10/1975 - 1/9/1987 - 12/29/1975 - 1/20/1977 - |
| 16-15-217-014-0000 16-15-214-013-0000 16-13-404-026-0000 | 4145 W MONROE ST 4223 W JACKSON BLVD 4127 W ADAMS ST 2740 W LEXINGTON ST | Owned by City - Owned by City - Owned by City - Owned by City - | RT-4 RT-4 RT-4 RT-4 | 28 EAST GARFIELD PARK 28 WEST GARFIELD PARK 28 WEST GARFIELD PARK 28 WEST GARFIELD PARK 28 EAST GARFIELD PARK | Partially Verified Partially Verified Partially Verified Partially Verified Partially Verified Partially Verified | 4/10/1975 - 1/9/1987 - 12/29/1975 - |
| 16-15-217-014-0000 16-15-214-013-0000 16-13-404-026-0000 16-15-218-010-0000 | 4145 W MONROE ST 4223 W JACKSON BLVD 4127 W ADAMS ST 2740 W LEXINGTON ST 4131 W JACKSON BLVD | Owned by City - | RT-4 RT-4 RT-4 RT-4 RT-4 | 28 EAST GARFIELD PARK 28 WEST GARFIELD PARK 28 WEST GARFIELD PARK 28 WEST GARFIELD PARK 28 EAST GARFIELD PARK 28 WEST GARFIELD PARK | Partially Verified Partially Verified Partially Verified Partially Verified Partially Verified Unverified | 4/10/1975 - 1/9/1987 - 12/29/1975 - 1/20/1977 - 5/18/1972 - |
| 16-15-217-014-0000 16-15-214-013-0000 16-13-404-026-0000 16-15-218-010-0000 16-13-129-037-0000 | 4145 W MONROE ST 4223 W JACKSON BLVD 4127 W ADAMS ST 2740 W LEXINGTON ST 4131 W JACKSON BLVD 3122 W HARRISON ST | Owned by City - | RT-4 RT-4 RT-4 RT-4 RT-4 B3-3 | 28 EAST GARFIELD PARK 28 WEST GARFIELD PARK 28 WEST GARFIELD PARK 28 WEST GARFIELD PARK 28 EAST GARFIELD PARK 28 WEST GARFIELD PARK 28 WEST GARFIELD PARK 28 EAST GARFIELD PARK | Partially Verified Partially Verified Partially Verified Partially Verified Partially Verified Unverified - Partially Verified | 4/10/1975 - 1/9/1987 - 12/29/1975 - 1/20/1977 - |
| 16-15-217-014-0000 16-15-214-013-0000 16-13-404-026-0000 16-15-218-010-0000 16-13-129-037-0000 16-15-107-043-0000 | 4145 W MONROE ST 4223 W JACKSON BLVD 4127 W ADAMS ST 2740 W LEXINGTON ST 4131 W JACKSON BLVD 3122 W HARRISON ST 4406 W WILCOX ST | Owned by City - | RT-4 RT-4 RT-4 RT-4 RT-4 B3-3 RT-4 | 28 EAST GARFIELD PARK 28 WEST GARFIELD PARK 28 WEST GARFIELD PARK 28 WEST GARFIELD PARK 28 EAST GARFIELD PARK 28 WEST GARFIELD PARK 28 EAST GARFIELD PARK 28 EAST GARFIELD PARK 28 WEST GARFIELD PARK | Partially Verified Partially Verified Partially Verified Partially Verified Partially Verified Unverified - Partially Verified Unverified - Unverified | 4/10/1975 - 1/9/1987 - 12/29/1975 - 1/20/1977 - 5/18/1972 - |
| 16-15-217-014-0000 16-15-214-013-0000 16-13-404-026-0000 16-15-218-010-0000 16-13-129-037-0000 16-13-129-037-0000 16-15-25-025-0000 | 4145 W MONROE ST 4223 W JACKSON BLVD 4127 W ADAMS ST 2740 W LEXINGTON ST 4131 W JACKSON BLVD 3122 W HARRISON ST 4406 W WILCOX ST 4258 W CONGRESS PKWY | Owned by City - | RT-4 RT-4 RT-4 RT-4 RT-4 B3-3 RT-4 RT-4 | 28 EAST GARFIELD PARK 28 WEST GARFIELD PARK 28 WEST GARFIELD PARK 28 WEST GARFIELD PARK 28 EAST GARFIELD PARK 28 WEST GARFIELD PARK 28 EAST GARFIELD PARK 28 WEST GARFIELD PARK 28 WEST GARFIELD PARK 28 WEST GARFIELD PARK | Partially Verified Partially Verified Partially Verified Partially Verified Partially Verified Unverified Partially Verified Unverified Unverified Unverified Unverified Unverified - | 4/10/1975 - 1/9/1987 - 12/29/1975 - 1/20/1977 - 5/18/1972 - |
| 16-15-217-014-0000 16-15-214-013-0000 16-13-404-026-0000 16-15-218-010-0000 16-13-129-037-0000 16-15-107-043-0000 | 4145 W MONROE ST 4223 W JACKSON BLVD 4127 W ADAMS ST 2740 W LEXINGTON ST 4131 W JACKSON BLVD 3122 W HARRISON ST 4406 W WILCOX ST | Owned by City - | RT-4 RT-4 RT-4 RT-4 RT-4 B3-3 RT-4 | 28 EAST GARFIELD PARK 28 WEST GARFIELD PARK 28 WEST GARFIELD PARK 28 WEST GARFIELD PARK 28 EAST GARFIELD PARK 28 WEST GARFIELD PARK 28 EAST GARFIELD PARK 28 EAST GARFIELD PARK 28 WEST GARFIELD PARK | Partially Verified Partially Verified Partially Verified Partially Verified Partially Verified Unverified - Partially Verified Unverified - Unverified | 4/10/1975 - 1/9/1987 - 12/29/1975 - 1/20/1977 - 5/18/1972 - |
| 16-15-217-014-0000 16-15-214-013-0000 16-13-404-026-0000 16-15-218-010-0000 16-13-129-037-0000 16-13-129-037-0000 16-15-25-025-0000 | 4145 W MONROE ST 4223 W JACKSON BLVD 4127 W ADAMS ST 2740 W LEXINGTON ST 4131 W JACKSON BLVD 3122 W HARRISON ST 4406 W WILCOX ST 4258 W CONGRESS PKWY | Owned by City - | RT-4 RT-4 RT-4 RT-4 RT-4 B3-3 RT-4 RT-4 | 28 EAST GARFIELD PARK 28 WEST GARFIELD PARK 28 WEST GARFIELD PARK 28 WEST GARFIELD PARK 28 EAST GARFIELD PARK 28 WEST GARFIELD PARK 28 EAST GARFIELD PARK 28 WEST GARFIELD PARK 28 WEST GARFIELD PARK 28 WEST GARFIELD PARK | Partially Verified Partially Verified Partially Verified Partially Verified Partially Verified Unverified Partially Verified Unverified Unverified Unverified Unverified Unverified - | 4/10/1975 - 1/9/1987 - 12/29/1975 - 1/20/1977 - 5/18/1972 - |
| 16-15-217-014-0000 16-15-214-013-0000 16-13-404-026-0000 16-13-129-037-0000 16-13-129-037-0000 16-15-107-043-0000 16-15-225-025-0000 16-09-313-003-0000 | 4145 W MONROE ST 4223 W JACKSON BLVD 4127 W ADAMS ST 2740 W LEXINGTON ST 4131 W JACKSON BLVD 3122 W HARRISON ST 4406 W WILCOX ST 4258 W CONGRESS PKWY 225 N LATROBE AVE | Owned by City - | RT-4 RT-4 RT-4 RT-4 RT-4 B3-3 RT-4 RT-4 RS-3 | 28 EAST GARFIELD PARK 28 WEST GARFIELD PARK 28 WEST GARFIELD PARK 28 WEST GARFIELD PARK 28 EAST GARFIELD PARK 28 WEST GARFIELD PARK 28 AUSTIN | Partially Verified Partially Verified Partially Verified Partially Verified Partially Verified Unverified Partially Verified Unverified Unverified Unverified Unverified Unverified Unverified Unverified Unverified | 4/10/1975 - 1/9/1987 - 12/29/1975 - 1/20/1977 - 5/18/1972 - |
| 16-15-217-014-0000 16-15-214-013-0000 16-15-214-013-0000 16-13-218-010-0000 16-13-129-037-0000 16-13-129-037-0000 16-15-225-025-0000 16-09-313-003-00000 16-09-323-303-00000 16-10-328-019-0000 | 4145 W MONROE ST 4223 W JACKSON BIVD 4127 W ADAMS ST 2740 W LEXINGTON ST 4131 W JACKSON BIVD 3122 W HARRISON ST 4406 W WILCOX ST 4258 W CONGRESS PKWY 225 N LATROBE AVE 18 N LATROBE AVE | Owned by City | RT-4 RT-4 RT-4 RT-4 RT-4 B3-3 RT-4 RT-4 RS-3 RS-3 | 28 EAST GARFIELD PARK 28 WEST GARFIELD PARK 28 WEST GARFIELD PARK 28 WEST GARFIELD PARK 28 EAST GARFIELD PARK 28 WEST GARFIELD PARK 28 EAST GARFIELD PARK 28 WEST GARFIELD PARK 28 WEST GARFIELD PARK 28 WEST GARFIELD PARK 28 WEST GARFIELD PARK 28 AUSTIN 28 AUSTIN | Partially Verified Partially Verified Partially Verified Partially Verified Partially Verified Unverified | 4/10/1975 - 1/9/1987 - 1/9/1987 - 1/2/9/1975 - 1/20/1977 - 5/18/1972 - 6/30/1971 |
| 16-15-217-014-0000 16-13-214-013-0000 16-13-404-026-0000 16-15-218-010-0000 16-13-129-037-0000 16-15-107-043-0000 16-15-225-025-0000 16-09-313-003-0000 16-09-323-030-0000 | 4145 W MONROE ST 4223 W JACKSON BLVD 4127 W ADAMS ST 2740 W LEXINGTON ST 4131 W JACKSON BLVD 3122 W HARRISON ST 4406 W WILCOX ST 4258 W CONGRESS PKWY 225 N LATROBE AVE 18 N LATROBE AVE 4742 W MADISON ST | Owned by City - | RT-4 RT-4 RT-4 RT-4 RT-4 B3-3 RT-4 RT-4 RS-3 RS-3 B3-2 | 28 EAST GARFIELD PARK 28 WEST GARFIELD PARK 28 WEST GARFIELD PARK 28 WEST GARFIELD PARK 28 EAST GARFIELD PARK 28 WEST GARFIELD PARK 28 AUSTIN 28 AUSTIN 28 AUSTIN | Partially Verified Partially Verified Partially Verified Partially Verified Partially Verified Unverified | 4/10/1975 - 1/9/1987 - 12/29/1975 - 1/20/1977 - 5/18/1972 - |
| 16-15-217-014-0000 16-15-214-013-0000 16-13-404-026-0000 16-15-218-010-0000 16-13-129-037-0000 16-15-107-043-0000 16-15-225-025-0000 16-09-313-003-00000 16-10-328-019-0000 16-10-328-31-013-00000 16-10-331-013-00000 | 4145 W MONROE ST 4223 W JACKSON BIVD 4127 W ADAMS ST 2740 W LEXINGTON ST 4131 W JACKSON BIVD 3122 W HARRISON ST 4406 W WILCOX ST 4258 W CONGRESS PKWY 225 N LATROBE AVE 18 N LATROBE AVE 4742 W MADISON ST 3949 W ADAMS ST 4421 W WASHINGTON BIVD | Owned by City | RT-4 RT-4 RT-4 RT-4 RT-4 B3-3 RT-4 RT-4 RS-3 RS-3 B3-2 RM-5 RT-4 | 28 EAST GARFIELD PARK 28 WEST GARFIELD PARK 28 WEST GARFIELD PARK 28 WEST GARFIELD PARK 28 EAST GARFIELD PARK 28 EAST GARFIELD PARK 28 WEST GARFIELD PARK 28 WEST GARFIELD PARK 28 WEST GARFIELD PARK 28 WEST GARFIELD PARK 28 AUSTIN 28 AUSTIN 28 AUSTIN 28 WEST GARFIELD PARK | Partially Verified Partially Verified Partially Verified Partially Verified Partially Verified Unverified | 4/10/1975 - 1/9/1987 - 12/29/1975 - 1/20/1977 - 5/18/1972 - 6/30/1971 - |
| 16-15-217-014-0000 16-15-214-013-0000 16-13-404-026-0000 16-13-218-010-0000 16-13-129-037-0000 16-13-129-037-0000 16-15-225-025-0000 16-09-313-003-00000 16-10-328-019-0000 16-10-328-019-0000 16-10-3103-000000 16-10-3103-00000000000000000000000000000 | 4145 W MONROE ST 4223 W JACKSON BILVD 4127 W ADAMS ST 2740 W LEXINGTON ST 4131 W JACKSON BILVD 3122 W HARRISON ST 4406 W WILCOX ST 4258 W CONGRESS PKWY 225 N LATROBE AVE 18 N LATROBE AVE 18 N LATROBE AVE 4742 W MADISON ST 3949 W ADAMS ST 4421 W WASHINGTON BILVD 4543 W HARRISON ST | Owned by City | RT-4 RT-4 RT-4 RT-4 B3-3 RT-4 RT-4 RS-3 RS-3 B3-2 RM-5 RT-4 M1-2 | 28 EAST GARFIELD PARK 28 WEST GARFIELD PARK 28 WEST GARFIELD PARK 28 WEST GARFIELD PARK 28 EAST GARFIELD PARK 28 WEST GARFIELD PARK 28 AUSTIN 28 AUSTIN 28 AUSTIN 28 AUSTIN 28 WEST GARFIELD PARK | Partially Verified Partially Verified Partially Verified Partially Verified Partially Verified Unverified Partially Verified Partially Verified Partially Verified | 4/10/1975 - 1/9/1987 - 1/9/1987 - 1/2/9/1975 - 1/20/1977 - 5/18/1972 - 6/30/1971 |
| 16-15-217-014-0000 16-15-214-013-0000 16-15-218-010-0000 16-13-129-037-0000 16-13-129-037-0000 16-13-129-037-0000 16-09-313-003-0000 16-09-323-030-0000 16-10-328-019-0000 16-10-331-013-00000 16-10-331-013-00000 16-10-331-013-00000 16-10-104-032-00000 | 4145 W MONROE ST 4223 W JACKSON BLVD 4127 W ADAMS ST 2740 W LEXINGTON ST 4131 W JACKSON BLVD 3122 W HARRISON ST 4406 W WILCOX ST 4258 W CONGRESS PKWY 225 N LATROBE AVE 18 N LATROBE AVE 18 N LATROBE AVE 19 W MADISON ST 3949 W ADAMS ST 4421 W WASHINGTON BLVD 4543 W HARRISON ST 4720 W ERIE ST | Owned by City - | RT-4 RT-4 RT-4 RT-4 RT-4 B3-3 RT-4 RS-3 RS-3 B3-2 RM-5 RT-4 M1-2 RS-3 | 28 EAST GARFIELD PARK 28 WEST GARFIELD PARK 28 WEST GARFIELD PARK 28 WEST GARFIELD PARK 28 EAST GARFIELD PARK 28 EAST GARFIELD PARK 28 WEST GARFIELD PARK 28 WEST GARFIELD PARK 28 WEST GARFIELD PARK 28 WEST GARFIELD PARK 28 AUSTIN 28 AUSTIN 28 AUSTIN 28 WEST GARFIELD PARK | Partially Verified Partially Verified Partially Verified Partially Verified Partially Verified Unverified Unverified Unverified Unverified Unverified Unverified Unverified Partially Verified Unverified Partially Verified Unverified Partially Verified Unverified | 4/10/1975 - 1/9/1987 - 12/29/1975 - 1/20/1977 - 5/18/1972 - 6/30/1971 3/1/1978 - 2/3/1975 - |
| 16-15-217-014-0000 16-15-214-013-0000 16-13-404-026-0000 16-15-218-010-0000 16-13-129-037-0000 16-13-129-037-0000 16-15-225-025-0000 16-09-313-003-00000 16-10-328-019-0000 16-10-328-019-0000 16-11-313-013-00000 16-15-131-1020-00000 16-10-104-032-00000 16-13-311-025-00000 | 4145 W MONROE ST 4223 W JACKSON BIVD 4127 W ADAMS ST 2740 W LEXINGTON ST 4131 W JACKSON BIVD 3122 W HARRISON ST 4406 W WILCOX ST 4258 W CONGRESS PKWY 225 N LATROBE AVE 18 N LATROBE AVE 4742 W MADISON ST 3949 W ADAMS ST 4421 W WASHINGTON BIVD 4543 W HARRISON ST 4720 W ERIE ST 2840 W POLK ST | Owned by City | RT-4 RT-4 RT-4 RT-4 RT-4 B3-3 RT-4 RS-3 RS-3 B3-2 RM-5 RT-4 M1-2 RS-3 | 28 EAST GARFIELD PARK 28 WEST GARFIELD PARK 28 WEST GARFIELD PARK 28 WEST GARFIELD PARK 28 EAST GARFIELD PARK 28 EAST GARFIELD PARK 28 WEST GARFIELD PARK 28 WEST GARFIELD PARK 28 WEST GARFIELD PARK 28 WEST GARFIELD PARK 28 AUSTIN 28 AUSTIN 28 AUSTIN 28 WEST GARFIELD PARK 28 AUSTIN 28 AUSTIN 38 AUSTIN 48 A | Partially Verified Partially Verified Partially Verified Partially Verified Partially Verified Unverified Partially Verified Unverified Partially Verified | 4/10/1975 - 1/9/1987 - 1/9/1987 - 1/20/1975 - 1/20/1977 - 5/18/1972 - 6/30/1971 |
| 16-15-217-014-0000 16-15-214-013-0000 16-13-404-026-0000 16-13-218-010-0000 16-13-129-037-0000 16-13-129-037-0000 16-15-225-025-0000 16-09-313-003-00000 16-10-328-019-0000 16-10-328-019-0000 16-10-311-020-0000 16-10-311-020-0000 16-11-311-025-00000 16-13-311-025-00000 16-13-311-025-00000 16-13-311-025-00000 16-13-311-025-00000 | 4145 W MONROE ST 4223 W JACKSON BILVD 4127 W ADAMS ST 2740 W LEXINGTON ST 4131 W JACKSON BILVD 3122 W HARRISON ST 4406 W WILCOX ST 4258 W CONGRESS PKWY 225 N LATROBE AVE 18 N LATROBE AVE 18 N LATROBE AVE 4742 W MADISON ST 3949 W ADAMS ST 4421 W WASHINGTON BILVD 4543 W HARRISON ST 4720 W ERIE ST 2840 W POLK ST 3449 W MADISON ST | Owned by City - | RT-4 RT-4 RT-4 RT-4 RT-4 RT-4 RT-4 RS-3 RS-3 B3-2 RM-5 RT-4 M1-2 RS-3 RT-4 | 28 EAST GARFIELD PARK 28 WEST GARFIELD PARK 28 WEST GARFIELD PARK 28 WEST GARFIELD PARK 28 EAST GARFIELD PARK 28 WEST GARFIELD PARK 28 AUSTIN 28 AUSTIN 28 AUSTIN 28 WEST GARFIELD PARK 28 AUSTIN 28 EAST GARFIELD PARK 28 EAST GARFIELD PARK 28 EAST GARFIELD PARK | Partially Verified Partially Verified Partially Verified Partially Verified Partially Verified Unverified Unverified Unverified Unverified Unverified Unverified Unverified Partially Verified Unverified Unverified Partially Verified Unverified Partially Verified Partially Verified Partially Verified Partially Verified Partially Verified | 4/10/1975 - 1/9/1987 - 12/29/1975 - 1/20/1977 - 5/18/1972 - 6/30/1971 - 3/11/1978 - 2/3/1975 - 7/6/1979 - 3/24/1970 - |
| 16-15-217-014-0000 16-15-214-013-0000 16-15-214-013-0000 16-13-29-037-0000 16-13-129-037-0000 16-13-129-037-0000 16-13-129-037-0000 16-09-313-003-0000 16-09-323-030-0000 16-10-328-019-0000 16-10-331-013-0000 16-11-31-013-0000 16-13-31-10-00000 16-13-31-10-00000 16-11-31-10-10-00000 16-11-31-10-10-00000 16-11-219-010-00000 16-11-219-010-00000 | 4145 W MONROE ST 4223 W JACKSON BLVD 4127 W ADAMS ST 2740 W LEXINGTON ST 4131 W JACKSON BLVD 3122 W HARRISON ST 4406 W WILCOX ST 4258 W CONGRESS PKWY 225 N LATROBE AVE 18 N LATROBE AVE 18 N LATROBE AVE 4742 W MADISON ST 3949 W ADAMS ST 4421 W WASHINGTON BLVD 4543 W HARRISON ST 4720 W ERIE ST 2840 W POLK ST 3449 W MADISON ST 3421 S HOMAN AVE | Owned by City - | RT-4 RT-4 RT-4 RT-4 B3-3 RT-4 RT-4 RS-3 B3-2 RM-5 RT-4 M1-2 RS-3 RT-4 C1-3 RM-5 | 28 EAST GARFIELD PARK 28 WEST GARFIELD PARK 28 WEST GARFIELD PARK 28 WEST GARFIELD PARK 28 EAST GARFIELD PARK 28 EAST GARFIELD PARK 28 WEST GARFIELD PARK 28 WEST GARFIELD PARK 28 WEST GARFIELD PARK 28 WEST GARFIELD PARK 28 AUSTIN 28 AUSTIN 28 WEST GARFIELD PARK 28 WEST GARFIELD PARK 28 WEST GARFIELD PARK 28 WEST GARFIELD PARK 28 AUSTIN 28 EAST GARFIELD PARK 28 AUSTIN 28 EAST GARFIELD PARK 28 AUSTIN 28 EAST GARFIELD PARK | Partially Verified Partially Verified Partially Verified Partially Verified Partially Verified Partially Verified Unverified Unverified Unverified Unverified Unverified Unverified Partially Verified Unverified Partially Verified Unverified Partially Verified Partially Verified Partially Verified Partially Verified Partially Verified | 4/10/1975 - 1/9/1987 - 12/29/1975 - 1/20/1977 - 5/18/1972 - 6/30/1971 3/1/1978 - 2/3/1975 - 7/6/1979 - 3/24/1970 - 9/27/1971 - |
| 16-15-217-014-0000 16-15-214-013-0000 16-13-2404-026-0000 16-13-218-010-0000 16-13-129-037-0000 16-13-129-037-0000 16-15-225-025-0000 16-09-313-003-00000 16-10-328-019-0000 16-10-328-019-0000 16-15-131-020-0000 16-15-131-020-0000 16-13-31-013-00000 16-13-31-013-00000 16-13-31-013-00000 16-13-31-013-00000 16-13-31-013-000000 16-13-31-013-000000000000000000000000000 | 4145 W MONROE ST 4223 W JACKSON BIVD 4127 W ADAMS ST 2740 W LEXINGTON ST 4131 W JACKSON BIVD 3122 W HARRISON ST 4406 W WILCOX ST 4258 W CONGRESS PKWY 225 N LATROBE AVE 18 N LATROBE AVE 4742 W MADISON ST 3949 W ADAMS ST 4421 W WASHINGTON BLVD 4543 W HARRISON ST 4720 W ERIE ST 2840 W POLK ST 3449 W MADISON ST 321 S HOMAN AVE 2728 W FLOURNOY ST | Owned by City | RT-4 RT-4 RT-4 RT-4 RT-4 RT-4 RT-4 RT-3 RS-3 RS-3 B3-2 RM-5 RT-4 M1-2 RS-3 RT-4 C1-3 RM-5 RT-4 C1-3 RM-5 | 28 EAST GARFIELD PARK 28 WEST GARFIELD PARK 28 WEST GARFIELD PARK 28 WEST GARFIELD PARK 28 EAST GARFIELD PARK 28 EAST GARFIELD PARK 28 WEST GARFIELD PARK 28 WEST GARFIELD PARK 28 WEST GARFIELD PARK 28 AUSTIN 28 AUSTIN 28 AUSTIN 28 WEST GARFIELD PARK 28 EAST GARFIELD PARK | Partially Verified Partially Verified Partially Verified Partially Verified Partially Verified Partially Verified Unverified Unverified Unverified Unverified Unverified Unverified Unverified Unverified Partially Verified | 4/10/1975 - 1/9/1987 - 12/29/1975 - 1/20/1977 - 5/18/1972 - 6/30/1971 - 3/1/1978 - 2/3/1975 - 7/6/1979 - 3/24/1970 - 9/27/1971 - 1/6/1983 - |
| 16-15-217-014-0000 16-15-214-013-0000 16-13-240-013-0000 16-13-218-010-0000 16-13-129-037-0000 16-13-129-037-0000 16-13-25-025-0000 16-09-313-003-0000 16-10-328-019-0000 16-10-328-019-0000 16-10-313-013-00000 16-10-313-013-00000 16-11-311-020-0000 16-11-311-020-0000 16-11-311-020-0000 16-11-31-01-01-01-01-01-01-01-01-01-01-01-01-01 | 4145 W MONROE ST 4223 W JACKSON BLVD 4127 W ADAMS ST 2740 W LEXINGTON ST 4131 W JACKSON BLVD 3122 W HARRISON ST 4406 W WILCOX ST 4258 W CONGRESS PKWY 225 N LATROBE AVE 18 N LATROBE AVE 1474 LATROBE AVE 4742 W MADISON ST 3949 W ADAMS ST 4421 W WASHINGTON BLVD 4543 W HARRISON ST 4720 W ERIE ST 2840 W POLK ST 3449 W MADISON ST 321 S HOMAN AVE 2728 W FLOURNOY ST 3848 W ADAMS ST | Owned by City - | RT-4 RT-4 RT-4 RT-4 RT-4 RT-4 RT-4 RT-4 | 28 EAST GARFIELD PARK 28 WEST GARFIELD PARK 28 WEST GARFIELD PARK 28 WEST GARFIELD PARK 28 EAST GARFIELD PARK 28 WEST GARFIELD PARK 28 AUSTIN 28 AUSTIN 28 AUSTIN 28 WEST GARFIELD PARK 28 EAST GARFIELD PARK | Partially Verified Partially Verified Partially Verified Partially Verified Partially Verified Partially Verified Unverified Unverified Unverified Unverified Unverified Unverified Unverified Partially Verified Unverified Partially Verified | 4/10/1975 - 1/9/1987 - 12/29/1975 - 1/20/1977 - 5/18/1972 - 6/30/1971 - 3/1/1978 - 2/3/1975 - 7/6/1979 - 3/24/1970 - 9/27/1971 - 1/6/1983 - 7/2/1970 - |
| 16-15-217-014-0000 16-15-214-013-0000 16-15-218-010-0000 16-15-218-010-0000 16-15-218-010-0000 16-15-218-010-0000 16-15-25-025-0000 16-15-25-025-0000 16-09-323-030-0000 16-10-328-019-0000 16-10-328-019-0000 16-11-311-020-0000 16-11-311-020-0000 16-13-311-020-0000 16-13-311-020-0000 16-13-311-020-0000 16-13-311-020-0000 16-13-311-020-0000 16-14-105-018-0000 16-14-105-018-00000 16-13-303-041-00000 16-13-303-041-00000 | 4145 W MONROE ST 4223 W JACKSON BLVD 4127 W ADAMS ST 2740 W LEXINGTON ST 4131 W JACKSON BLVD 3122 W HARRISON ST 4406 W WILCOX ST 4258 W CONGRESS PKWY 225 N LATROBE AVE 18 N LATROBE AVE 18 N LATROBE AVE 4742 W MADISON ST 3949 W ADAMS ST 4421 W WASHINGTON BLVD 4543 W HARRISON ST 4720 W ERIE ST 2840 W POLK ST 3449 W MADISON ST 321 S HOMAN AVE 2728 W FLOURNOY ST 3848 W ADAMS ST | Owned by City | RT-4 RT-4 RT-4 RT-4 RT-4 B3-3 RT-4 RT-4 RS-3 RS-3 RS-3 RS-3 RS-3 RT-4 M1-2 RS-3 RT-4 C1-3 RM-5 RT-4 RM-5 RT-4 RM-5 RT-4 | 28 EAST GARFIELD PARK 28 WEST GARFIELD PARK 28 WEST GARFIELD PARK 28 WEST GARFIELD PARK 28 EAST GARFIELD PARK 28 EAST GARFIELD PARK 28 EAST GARFIELD PARK 28 WEST GARFIELD PARK 28 WEST GARFIELD PARK 28 WEST GARFIELD PARK 28 AUSTIN 28 AUSTIN 28 AUSTIN 28 WEST GARFIELD PARK 28 WEST GARFIELD PARK 28 WEST GARFIELD PARK 28 WEST GARFIELD PARK 28 EAST GARFIELD PARK | Partially Verified Partially Verified Partially Verified Partially Verified Partially Verified Unverified Unverified Unverified Unverified Unverified Unverified Unverified Unverified Partially Verified Unverified Partially Verified | 4/10/1975 - 1/9/1987 - 12/29/1975 - 1/20/1977 - 5/18/1972 - 6/30/1971 - 3/1/1978 - 2/3/1975 - 7/6/1979 - 3/24/1970 - 9/27/1971 - 1/6/1983 - |
| 16-15-217-014-0000 16-15-214-013-0000 16-13-2404-026-0000 16-13-218-010-0000 16-13-129-037-0000 16-13-129-037-0000 16-15-225-025-0000 16-09-313-003-00000 16-10-328-019-0000 16-10-328-019-0000 16-11-106-003-00000 16-15-131-020-00000 16-11-132-000000 16-11-106-003-00000000000000000000000000 | 4145 W MONROE ST 4223 W JACKSON BIVD 4127 W ADAMS ST 2740 W LEXINGTON ST 4131 W JACKSON BIVD 3122 W HARRISON ST 4406 W WILCOX ST 4258 W CONGRESS PKWY 225 N LATROBE AVE 18 N LATROBE AVE 4742 W MADISON ST 3949 W ADAMS ST 4421 W WASHINGTON BLVD 4543 W HARRISON ST 4720 W ERIE ST 2840 W POLK ST 3449 W MADISON ST 3215 HOMMAN AVE 2728 W FLOURNOY ST 3848 W ADAMS ST 4808 W FLOURNOY ST 4930 W GLOUNNOY ST 4930 W GLOUNNOY ST 4930 W GLOUNNOY ST | Owned by City | RT-4 RT-4 RT-4 RT-4 RT-4 RT-4 RT-4 RT-4 | 28 EAST GARFIELD PARK 28 WEST GARFIELD PARK 28 WEST GARFIELD PARK 28 WEST GARFIELD PARK 28 EAST GARFIELD PARK 28 EAST GARFIELD PARK 28 EAST GARFIELD PARK 28 WEST GARFIELD PARK 28 WEST GARFIELD PARK 28 WEST GARFIELD PARK 28 AUSTIN 28 AUSTIN 28 AUSTIN 28 WEST GARFIELD PARK 28 WEST GARFIELD PARK 28 WEST GARFIELD PARK 28 WEST GARFIELD PARK 28 EAST GARFIELD PARK | Partially Verified Partially Verified Partially Verified Partially Verified Partially Verified Partially Verified Unverified Unverified Unverified Unverified Unverified Unverified Partially Verified Unverified Partially Verified | 4/10/1975 - 1/9/1987 - 12/29/1975 - 1/20/1977 - 5/18/1972 - 6/30/1971 - 3/1/1978 - 2/3/1975 - 7/6/1979 - 3/24/1970 - 9/27/1971 - 1/6/1983 - 7/2/1970 - |
| 16-15-217-014-0000 16-15-214-013-0000 16-13-244-026-0000 16-13-218-010-0000 16-13-129-037-0000 16-13-129-037-0000 16-15-225-025-0000 16-09-313-003-0000 16-10-328-019-0000 16-10-328-019-0000 16-10-328-019-0000 16-11-311-020-0000 16-11-311-020-0000 16-11-311-020-0000 16-11-311-020-0000 16-11-311-020-0000 16-13-310-30-0000 16-13-310-30-0000 16-13-303-00000 16-13-303-00000 16-13-303-00000 16-13-303-00000 16-13-303-00000 16-13-303-000000 16-13-303-000000000000000000000000000000 | 4145 W MONROE ST 4223 W JACKSON BLVD 4127 W ADAMS ST 2740 W LEXINGTON ST 4131 W JACKSON BLVD 3132 W HARRISON ST 4406 W WILCOX ST 4258 W CONGRESS PKWY 225 N LATROBE AVE 18 N LATROBE AVE 18 N LATROBE AVE 14742 W MADISON ST 3949 W ADAMS ST 4421 W WASHINGTON BLVD 4543 W HARRISON ST 4720 W ERIE ST 2840 W POLK ST 3449 W MADISON ST 321 S HOMAN AVE 2728 W FLOURNOY ST 3848 W ADAMS ST 2808 W FLOURNOY ST 3848 W ADAMS ST 2808 W FLOURNOY ST 4030 W GLADYS AVE 4011 W SUPERIOR ST | Owned by City - | RT-4 RT-4 RT-4 RT-4 RT-4 RT-4 RT-4 RT-4 | 28 EAST GARFIELD PARK 28 WEST GARFIELD PARK 28 WEST GARFIELD PARK 28 WEST GARFIELD PARK 28 EAST GARRIELD PARK 28 WEST GARFIELD PARK 28 AUSTIN 28 AUSTIN 28 AUSTIN 28 WEST GARFIELD PARK 28 WEST GARFIELD PARK 28 WEST GARFIELD PARK 28 WEST GARFIELD PARK 28 EAST GARFIE | Partially Verified Partially Verified Partially Verified Partially Verified Partially Verified Partially Verified Unverified Unverified Unverified Unverified Unverified Unverified Unverified Unverified Partially Verified Unverified Partially Verified | 4/10/1975 - 1/9/1987 - 12/29/1975 - 1/20/1977 - 5/18/1972 - 6/30/1971 - 3/1/1978 - 2/3/1975 - 7/6/1979 - 3/24/1970 - 9/27/1971 - 1/6/1983 - 7/2/1970 - |
| 16-15-217-014-0000 16-15-214-013-0000 16-15-214-013-0000 16-15-218-010-0000 16-15-218-010-0000 16-15-218-010-0000 16-15-25-025-0000 16-10-328-010-0000 16-10-328-019-0000 16-10-328-019-0000 16-10-331-013-0000 16-10-311-020-0000 16-13-311-025-0000 16-13-311-025-0000 16-13-311-025-0000 16-13-310-0000 16-13-30-010-0000 16-15-310-0000 16-15-310-0000 16-15-310-0000 16-10-010-010000 16-11-010-010000 16-11-010-010000 16-11-010-010000 16-11-010-0100000 16-11-010-0100000 16-11-010-010000000000 | 4145 W MONROE ST 4223 W JACKSON BLVD 4127 W ADAMS ST 2740 W LEXINGTON ST 4131 W JACKSON BLVD 3122 W HARRISON ST 4406 W WILCOX ST 4258 W CONGRESS PKWY 225 N LATROBE AVE 18 N LATROBE AVE 18 N LATROBE AVE 4742 W MADISON ST 3949 W ADAMS ST 4421 W WASHINGTON BLVD 4543 W HARRISON ST 4720 W ERIE ST 2840 W POLK ST 3449 W MADISON ST 321 S HOMAN AVE 2728 W FLOURNOY ST 3848 W ADAMS ST 2808 W FLOURNOY ST 4030 W GLADYS AVE 4611 W SUPERIOR ST 45506 W FULTON ST | Owned by City | RT-4 RT-4 RT-4 RT-4 RT-4 B3-3 RT-4 RT-4 RS-3 RS-3 RS-3 RS-3 RS-3 RT-4 M1-2 RS-3 RT-4 RM-5 RT-4 RM-5 RT-4 RM-5 RT-4 RM-5 RT-4 RM-5 RT-4 RM-1 RM-1 RM-1 RM-1 | 28 EAST GARFIELD PARK 28 WEST GARFIELD PARK 28 WEST GARFIELD PARK 28 WEST GARFIELD PARK 28 EAST GARFIELD PARK 28 EAST GARFIELD PARK 28 EAST GARFIELD PARK 28 WEST GARFIELD PARK 28 WEST GARFIELD PARK 28 WEST GARFIELD PARK 28 AUSTIN 28 AUSTIN 28 AUSTIN 28 WEST GARFIELD PARK 28 WEST GARFIELD PARK 28 WEST GARFIELD PARK 28 WEST GARFIELD PARK 28 EAST GARFIELD PARK 28 WEST GARFIELD PARK | Partially Verified Partially Verified Partially Verified Partially Verified Partially Verified Partially Verified Unverified Unverified Unverified Unverified Unverified Unverified Partially Verified Partially Verified Unverified Partially Verified Unverified Unverified Unverified Unverified Unverified Unverified Unverified Unverified | 4/10/1975 - 1/9/1987 - 12/29/1975 - 1/20/1977 - 5/18/1972 - 6/30/1971 3/1/1978 - 2/3/1975 - 7/6/1979 - 3/24/1970 - 9/27/1971 - 1/6/1983 - 7/2/1970 - 4/2/1970 - |
| 16-15-217-014-0000 16-15-214-013-0000 16-13-244-026-0000 16-13-218-010-0000 16-13-129-037-0000 16-13-129-037-0000 16-15-225-025-0000 16-09-313-003-0000 16-10-328-019-0000 16-10-328-019-0000 16-10-328-019-0000 16-11-311-020-0000 16-11-311-020-0000 16-11-311-020-0000 16-11-311-020-0000 16-11-311-020-0000 16-13-310-30-0000 16-13-310-30-0000 16-13-303-00000 16-13-303-00000 16-13-303-00000 16-13-303-00000 16-13-303-00000 16-13-303-000000 16-13-303-000000000000000000000000000000 | 4145 W MONROE ST 4223 W JACKSON BLVD 4127 W ADAMS ST 2740 W LEXINGTON ST 4131 W JACKSON BLVD 3132 W HARRISON ST 4406 W WILCOX ST 4258 W CONGRESS PKWY 225 N LATROBE AVE 18 N LATROBE AVE 18 N LATROBE AVE 14742 W MADISON ST 3949 W ADAMS ST 4421 W WASHINGTON BLVD 4543 W HARRISON ST 4720 W ERIE ST 2840 W POLK ST 3449 W MADISON ST 321 S HOMAN AVE 2728 W FLOURNOY ST 3848 W ADAMS ST 2808 W FLOURNOY ST 3848 W ADAMS ST 2808 W FLOURNOY ST 4030 W GLADYS AVE 4011 W SUPERIOR ST | Owned by City - | RT-4 RT-4 RT-4 RT-4 RT-4 RT-4 RT-4 RT-4 | 28 EAST GARFIELD PARK 28 WEST GARFIELD PARK 28 WEST GARFIELD PARK 28 WEST GARFIELD PARK 28 EAST GARRIELD PARK 28 WEST GARFIELD PARK 28 AUSTIN 28 AUSTIN 28 AUSTIN 28 WEST GARFIELD PARK 28 WEST GARFIELD PARK 28 WEST GARFIELD PARK 28 WEST GARFIELD PARK 28 EAST GARFIE | Partially Verified Partially Verified Partially Verified Partially Verified Partially Verified Partially Verified Unverified Unverified Unverified Unverified Unverified Unverified Unverified Unverified Partially Verified Unverified Partially Verified | 4/10/1975 - 1/9/1987 - 12/29/1975 - 1/20/1977 - 5/18/1972 - 6/30/1971 - 3/1/1978 - 2/3/1975 - 7/6/1979 - 3/24/1970 - 9/27/1971 - 1/6/1983 - 7/2/1970 - |
| 16-15-217-014-0000 16-15-214-013-0000 16-15-214-013-0000 16-15-218-010-0000 16-15-218-010-0000 16-15-218-010-0000 16-15-25-025-0000 16-10-328-010-0000 16-10-328-019-0000 16-10-328-019-0000 16-10-331-013-0000 16-10-311-020-0000 16-13-311-025-0000 16-13-311-025-0000 16-13-311-025-0000 16-13-310-0000 16-13-30-010-0000 16-15-310-0000 16-15-310-0000 16-15-310-0000 16-10-010-010000 16-11-010-010000 16-11-010-010000 16-11-010-010000 16-11-010-0100000 16-11-010-0100000 16-11-010-010000000000 | 4145 W MONROE ST 4223 W JACKSON BLVD 4127 W ADAMS ST 2740 W LEXINGTON ST 4131 W JACKSON BLVD 3122 W HARRISON ST 4406 W WILCOX ST 4258 W CONGRESS PKWY 225 N LATROBE AVE 18 N LATROBE AVE 18 N LATROBE AVE 4742 W MADISON ST 3949 W ADAMS ST 4421 W WASHINGTON BLVD 4543 W HARRISON ST 4720 W ERIE ST 2840 W POLK ST 3449 W MADISON ST 321 S HOMAN AVE 2728 W FLOURNOY ST 3848 W ADAMS ST 2808 W FLOURNOY ST 4030 W GLADYS AVE 4611 W SUPERIOR ST 45506 W FULTON ST | Owned by City | RT-4 RT-4 RT-4 RT-4 RT-4 B3-3 RT-4 RT-4 RS-3 RS-3 RS-3 RS-3 RS-3 RT-4 M1-2 RS-3 RT-4 RM-5 RT-4 RM-5 RT-4 RM-5 RT-4 RM-5 RT-4 RM-5 RT-4 RM-1 RM-1 RM-1 RM-1 | 28 EAST GARFIELD PARK 28 WEST GARFIELD PARK 28 WEST GARFIELD PARK 28 WEST GARFIELD PARK 28 EAST GARFIELD PARK 28 EAST GARFIELD PARK 28 EAST GARFIELD PARK 28 WEST GARFIELD PARK 28 WEST GARFIELD PARK 28 WEST GARFIELD PARK 28 AUSTIN 28 AUSTIN 28 AUSTIN 28 WEST GARFIELD PARK 28 WEST GARFIELD PARK 28 WEST GARFIELD PARK 28 WEST GARFIELD PARK 28 EAST GARFIELD PARK 28 WEST GARFIELD PARK | Partially Verified Partially Verified Partially Verified Partially Verified Partially Verified Partially Verified Unverified Unverified Unverified Unverified Unverified Unverified Partially Verified Partially Verified Unverified Partially Verified Unverified Unverified Unverified Unverified Unverified Unverified Unverified Unverified | 4/10/1975 - 1/9/1987 - 12/29/1975 - 1/20/1977 - 5/18/1972 - 6/30/1971 3/1/1978 - 2/3/1975 - 7/6/1979 - 3/24/1970 - 9/27/1971 - 1/6/1983 - 7/2/1970 - 4/2/1970 - |
| 16-15-217-014-0000 16-15-214-013-0000 16-13-2404-026-0000 16-13-218-010-0000 16-13-129-037-0000 16-13-129-037-0000 16-15-225-025-0000 16-09-313-003-0000 16-10-328-019-0000 16-10-328-019-0000 16-11-310-0000 16-11-31-010-0000 16-11-311-025-0000 16-11-311-025-0000 16-11-310-010-0000 16-11-310-010-0000 16-11-310-010-0000 16-11-310-010-0000 16-11-310-010-0000 16-11-310-010-0000 16-11-310-010-0000 16-11-310-010-0000 16-11-310-010-0000 16-11-310-010-0000 16-11-310-010-0000 16-11-310-010-0000 16-11-310-010-00000 16-11-310-010-00000 16-11-310-010-00000 16-11-310-010-00000 16-11-310-010-00000 16-11-310-010-00000 16-11-310-010-00000 | 4145 W MONROE ST 4223 W JACKSON BIVD 4127 W ADAMS ST 2740 W LEXINGTON ST 4131 W JACKSON BIVD 3122 W HARRISON ST 4406 W WILCOX ST 4258 W CONGRESS PKWY 225 N LATROBE AVE 18 N LATROBE AVE 4742 W MADISON ST 3499 W ADAMS ST 4421 W WASHINGTON BIVD 4543 W HARRISON ST 4720 W ERIE ST 2840 W POLK ST 3449 W MADISON ST 3215 HOMMAN AVE 2728 W FLOURNOY ST 3848 W ADAMS ST 4030 W GLADYS AVE 4611 W SUPERIOR ST 4030 W GLADYS AVE 4611 W SUPERIOR ST 4506 W FLUTON ST 3108 W HARRISON ST | Owned by City | RT-4 RT-4 RT-4 RT-4 RT-4 RT-4 RT-4 RT-3 RS-3 RS-3 RS-3 RS-3 RS-3 RT-4 M1-2 RS-3 RT-4 RM-5 RT-4 RT-4 RT-4 RT-4 RT-4 RT-4 RT-4 RT-2 RT-3 RT-3 RT-4 RT-4 RT-4 RT-4 RT-4 RT-4 RT-4 RT-4 | 28 EAST GARFIELD PARK 28 WEST GARFIELD PARK 28 WEST GARFIELD PARK 28 WEST GARFIELD PARK 28 EAST GARFIELD PARK 28 EAST GARFIELD PARK 28 EAST GARFIELD PARK 28 WEST GARFIELD PARK 28 WEST GARFIELD PARK 28 AUSTIN 28 AUSTIN 28 AUSTIN 28 AUSTIN 28 WEST GARFIELD PARK 28 WEST GARFIELD PARK 28 WEST GARFIELD PARK 28 EAST GARFIELD PARK 28 WEST GARFIELD PARK 28 AUSTIN 38 WEST GARFIELD PARK 38 PARFIELD PARK 38 PARFI | Partially Verified Partially Verified Partially Verified Partially Verified Partially Verified Partially Verified Unverified Unverified Unverified Unverified Unverified Unverified Unverified Partially Verified Unverified Partially Verified Unverified Unverified Unverified Partially Verified Partially Verified | 4/10/1975 - 1/9/1987 - 12/29/1975 - 1/20/1977 - 5/18/1972 - 6/30/1971 - 3/1/1978 - 2/3/1975 - 7/6/1979 - 3/24/1970 - 9/27/1971 - 1/6/1983 - 7/2/1970 - 4/2/1970 - 6/30/1971 - |
| 16-15-217-014-0000 16-15-214-013-0000 16-13-244-013-0000 16-13-2404-026-0000 16-13-218-010-0000 16-13-129-037-0000 16-13-129-037-0000 16-15-225-025-0000 16-09-313-003-0000 16-10-328-019-0000 16-10-328-019-0000 16-10-328-019-0000 16-11-104-003-00000 16-15-131-020-0000 16-13-310-1020-0000 16-13-310-1020-0000 16-13-310-1020-0000 16-13-303-010-0000 16-13-303-010-00000 16-13-109-010-00000 16-13-109-010-00000 16-13-109-010-00000 16-13-109-010-00000000 16-10-103-018-00000 16-10-103-018-00000 16-10-103-018-00000 16-13-1129-042-000000 16-13-1129-042-000000000000000000000000000000000 | 4145 W MONROE ST 4223 W JACKSON BLVD 4127 W ADAMS ST 2740 W LEXINGTON ST 4131 W JACKSON BLVD 3122 W HARRISON ST 4406 W WILCOX ST 4258 W CONGRESS PKWY 225 N LATROBE AVE 18 N LATROBE AVE 1742 W MADISON ST 3949 W ADAMS ST 4421 W WASHINGTON BLVD 4543 W HARRISON ST 4720 W ERIE ST 2840 W POLK ST 3449 W MADISON ST 321 S HOMAN AVE 2728 W FLOURNOY ST 3848 W ADAMS ST 2808 W FLOURNOY ST 4030 W GLADYS AVE 4611 W SUPERIOR ST 4500 W FULTON ST 4500 W FULTON ST 3108 W HARRISON ST 3108 W HARRISON ST 3108 W HARRISON ST | Owned by City - | RT-4 RT-4 RT-4 RT-4 RT-4 RT-4 RT-4 RT-4 | 28 EAST GARFIELD PARK 28 WEST GARFIELD PARK 28 WEST GARFIELD PARK 28 WEST GARFIELD PARK 28 EAST GARRIELD PARK 28 WEST GARFIELD PARK 28 AUSTIN 28 AUSTIN 28 AUSTIN 28 WEST GARFIELD PARK 28 WEST GARFIELD PARK 28 WEST GARFIELD PARK 28 WEST GARFIELD PARK 28 EAST GARFIELD PARK 28 WEST GARFIELD PARK 28 WEST GARFIELD PARK 28 WEST GARFIELD PARK 28 EAST GARFIELD PARK | Partially Verified Partially Verified Partially Verified Partially Verified Partially Verified Unverified Unverified Unverified Unverified Unverified Unverified Unverified Unverified Partially Verified Unverified Partially Verified Unverified Partially Verified Unverified Partially Verified Unverified Unverified Unverified Unverified Unverified Unverified Unverified Unverified Unverified Partially Verified Partially Verified Partially Verified Partially Verified Partially Verified Partially Verified | 4/10/1975 - 1/9/1987 - 12/29/1975 - 1/20/1977 - 5/18/1972 - 6/30/1971 - 3/1/1978 - 2/3/1975 - 7/6/1979 - 3/24/1970 - 9/27/1971 - 1/6/1983 - 7/2/1970 - 4/2/1970 - 6/30/1971 - |
| 16-15-217-014-0000 16-15-214-013-0000 16-15-214-013-0000 16-13-404-026-0000 16-15-218-010-0000 16-13-129-037-0000 16-13-129-037-0000 16-15-225-025-0000 16-09-313-003-0000 16-10-328-019-0000 16-10-328-019-0000 16-10-331-013-0000 16-113-11-020-0000 16-13-311-025-0000 16-13-311-025-0000 16-13-311-025-0000 16-13-310-018-0000 16-13-13-400-013-0000 16-13-13-400-013-0000 16-13-13-10-018-0000 16-13-13-10-018-0000 16-13-13-19-018-0000 16-13-13-19-018-0000 16-13-13-19-018-0000 16-13-13-19-018-0000 16-13-13-19-018-0000 16-13-113-117-00000 16-13-117-050-00000 16-13-117-050-00000 16-13-117-050-00000 16-13-117-050-00000 | 4145 W MONROE ST 4223 W JACKSON BLVD 4127 W ADAMS ST 2740 W LEXINGTON ST 4131 W JACKSON BLVD 3122 W HARRISON ST 4406 W WILCOX ST 4258 W CONGRESS PKWY 225 N LATROBE AVE 18 N LATROBE AVE 18 N LATROBE AVE 18 N LATROBE AVE 18 N LATROBE AVE 19 W MADISON ST 3949 W ADAMS ST 4421 W WASHINGTON BLVD 4543 W HARRISON ST 4720 W ERIE ST 2840 W POLK ST 3449 W MADISON ST 321 S HOMAN AVE 2728 W FLOURNOY ST 3848 W ADAMS ST 4030 W GLADYS AVE 4611 W SUPERIOR ST 4556 W FLOURNOY ST 3108 W HARRISON ST 3108 W HARRISON ST 3108 W HARRISON ST 3109 W GLADYS AVE 4611 W SUPERIOR ST 4506 W FLITON ST 3108 W HARRISON ST 3108 W HARRISON ST 3104 W FIFTH AVE 211 STROY ST | Owned by City | RT-4 RT-4 RT-4 RT-4 RT-4 RT-4 RT-4 RT-4 | 28 EAST GARFIELD PARK 28 WEST GARFIELD PARK 28 WEST GARFIELD PARK 28 WEST GARFIELD PARK 28 EAST GARFIELD PARK 28 EAST GARFIELD PARK 28 EAST GARFIELD PARK 28 WEST GARFIELD PARK 28 WEST GARFIELD PARK 28 WEST GARFIELD PARK 28 AUSTIN 28 AUSTIN 28 AUSTIN 28 WEST GARFIELD PARK 28 WEST GARFIELD PARK 28 WEST GARFIELD PARK 28 WEST GARFIELD PARK 28 EAST GARFIELD PARK 28 EAST GARFIELD PARK 28 EAST GARFIELD PARK 28 EAST GARFIELD PARK 28 WEST GARFIELD PARK 28 EAST GARFIELD PARK 28 WEST GARFIELD PARK 28 WEST GARFIELD PARK 28 WEST GARFIELD PARK 28 WEST GARFIELD PARK 28 EAST GARFIELD PARK | Partially Verified Partially Verified Partially Verified Partially Verified Partially Verified Partially Verified Unverified Unverified Unverified Unverified Unverified Unverified Unverified Unverified Partially Verified Unverified Unverified Unverified Unverified Partially Verified | 4/10/1975 - 1/9/1987 - 1/9/1987 - 1/20/1975 - 1/20/1977 - 5/18/1972 - 6/30/1971 - 3/11/1978 - 2/3/1975 - 7/6/1979 - 3/24/1970 - 9/27/1971 - 1/6/1983 - 7/2/1970 - 4/2/1970 - |
| 16-15-217-014-0000 16-15-214-013-0000 16-13-244-013-0000 16-13-2404-026-0000 16-13-218-010-0000 16-15-218-010-0000 16-15-218-010-0000 16-15-225-025-0000 16-09-313-003-00000 16-10-328-019-0000 16-10-328-019-0000 16-10-328-019-0000 16-11-104-003-00000 16-11-104-003-00000 16-11-104-003-00000 16-13-311-020-00000 16-13-311-020-00000 16-13-303-000000 16-13-303-000000000000000000000000000000 | 4145 W MONROE ST 4223 W JACKSON BLVD 4127 W ADAMS ST 2740 W LEXINGTON ST 4131 W JACKSON BLVD 3122 W HARRISON ST 4406 W WILCOX ST 4258 W CONGRESS PKWY 225 N LATROBE AVE 18 N MADISON ST 3949 W ADAMS ST 4722 W WABHINGTON BLVD 4543 W HARRISON ST 4720 W ERIE ST 2840 W POLK ST 3449 W MADISON ST 321 S HOMAN AVE 2728 W FLOURNOY ST 3848 W ADAMS ST 2808 W FLOURNOY ST 4030 W GLADYS AVE 4611 W SUPERIOR ST 4506 W FULTON ST 3108 W HARRISON ST 3104 W HIETH AVE 211 S TROY ST 725 N CICERO AVE 4404 W WILCOX ST | Owned by City | RT-4 RT-4 RT-4 RT-4 RT-4 RT-4 RT-4 RT-3 RT-3 RT-3 RT-3 RT-3 RT-5 RT-4 M1-2 RT-5 RT-4 RT-5 RT-4 RT-5 RT-4 RT-1 RT-1 RT-1 RT-1 RT-1 RT-1 RT-1 RT-1 | 28 EAST GARFIELD PARK 28 WEST GARFIELD PARK 28 WEST GARFIELD PARK 28 WEST GARFIELD PARK 28 EAST GARRIELD PARK 28 WEST GARFIELD PARK 28 AUSTIN 28 AUSTIN 28 AUSTIN 28 WEST GARFIELD PARK 28 WEST GARFIELD PARK 28 WEST GARFIELD PARK 28 WEST GARFIELD PARK 28 EAST GARFIELD PARK 28 WEST GARFIELD PARK 28 WEST GARFIELD PARK 28 WEST GARFIELD PARK 28 WEST GARFIELD PARK 28 EAST GARFIELD PARK 38 EAST GARFIE | Partially Verified Partially Verified Partially Verified Partially Verified Partially Verified Partially Verified Unverified Unverified Unverified Unverified Unverified Unverified Unverified Unverified Partially Verified Unverified Partially Verified Unverified Partially Verified Unverified Unverified Unverified Unverified Unverified Unverified Unverified Unverified Partially Verified Unverified Unverified Unverified Unverified Unverified Partially Verified | 4/10/1975 - 1/9/1987 - 12/29/1975 - 1/20/1977 - 5/18/1972 - 6/30/1971 - 3/1/1978 - 2/3/1975 - 7/6/1979 - 3/24/1970 - 9/27/1971 - 1/6/1983 - 7/2/1970 - 4/2/1970 - 6/30/1971 - |
| 16-15-217-014-0000 16-15-214-013-0000 16-13-2404-026-0000 16-13-218-010-0000 16-13-129-037-0000 16-13-129-037-0000 16-15-225-025-0000 16-09-313-003-0000 16-10-328-019-0000 16-10-328-019-0000 16-11-328-019-0000 16-11-311-020-0000 16-11-311-020-0000 16-11-311-020-0000 16-11-311-025-0000 16-11-310-0000 16-11-310-0000 16-11-310-0000 16-11-310-0000 16-11-310-018-0000 16-11-310-018-0000 16-11-310-018-0000 16-11-310-018-0000 16-11-310-018-0000 16-11-310-018-0000 16-11-310-018-0000 16-11-310-018-0000 16-11-310-018-0000 16-11-310-018-0000 16-11-310-018-0000 16-11-310-018-0000 16-11-310-018-0000 16-11-310-018-0000 16-11-310-018-0000 | 4145 W MONROE ST 4223 W JACKSON BIVD 4127 W ADAMS ST 2740 W LEXINGTON ST 4131 W JACKSON BIVD 3122 W HARRISON ST 4406 W WILCOX ST 4258 W CONGRESS PKWY 225 N LATROBE AVE 18 N LATROBE AVE 18 N LATROBE AVE 4742 W MADISON ST 3949 W ADAMS ST 4421 W WASHINGTON BIVD 4543 W HARRISON ST 4720 W ERE ST 2840 W POLK ST 3449 W MADISON ST 3215 HOMAN AVE 2728 W FLOURNOY ST 3848 W ADAMS ST 4030 W GLADYS AVE 4611 W SUPERIOR ST 4506 W PULTON ST 3108 W HARRISON ST 3108 W HARRISON ST 3108 W HARRISON ST 3109 W GLADYS AVE 4611 W SUPERIOR ST 4506 W PULTON ST 3108 W HARRISON ST 3108 W HARRISON ST 3109 W FIFTH AVE 211 STROY ST 725 N CICERO AVE | Owned by City | RT-4 RT-4 RT-4 RT-4 RT-4 RT-4 RT-4 RT-3 RS-3 RS-3 RS-3 RS-3 RS-3 RT-4 M1-2 RT-4 RM-5 RT-4 RM-5 RT-4 RM-5 RT-4 RM-5 RT-4 RM-5 RT-4 RM-5 RT-4 RT-4 RT-4 RT-4 RT-4 RT-4 RT-4 RT-5 RT-4 RT-4 RT-5 RT-6 RT-7 RT-7 RT-7 RT-7 RT-7 RT-7 RT-7 RT-7 | 28 EAST GARFIELD PARK 28 WEST GARFIELD PARK 28 WEST GARFIELD PARK 28 WEST GARFIELD PARK 28 EAST GARFIELD PARK 28 EAST GARFIELD PARK 28 EAST GARFIELD PARK 28 WEST GARFIELD PARK 28 WEST GARFIELD PARK 28 AUSTIN 28 AUSTIN 28 AUSTIN 28 AUSTIN 28 AUSTIN 28 WEST GARFIELD PARK 28 WEST GARFIELD PARK 28 EAST GARFIELD PARK 28 WEST GARFIELD PARK 28 EAST GARFIELD PARK | Partially Verified Partially Verified Partially Verified Partially Verified Partially Verified Partially Verified Unverified Unverified Unverified Unverified Unverified Unverified Unverified Unverified Partially Verified Unverified Unverified Unverified Unverified Partially Verified | 4/10/1975 - 1/9/1987 - 1/9/1987 - 1/20/1975 - 1/20/1977 - 5/18/1972 - 6/30/1971 - 3/11/1978 - 2/3/1975 - 7/6/1979 - 3/24/1970 - 9/27/1971 - 1/6/1983 - 7/2/1970 - 4/2/1970 - |

| 16-13-101-002-0000 | 3037 W MADISON ST | Owned by City | - | B3-3 | 28 EAST GARFIELD PARK | Unverified | - |
|------------------------------------------|-------------------------------------------|--------------------------------|---|--------------|------------------------|--------------------------|--------------|
| 16-13-326-032-0000 | 1138 S WHIPPLE ST | Owned by City | - | RT-4 | 28 NORTH LAWNDALE | Partially Verified | 8/23/1977 - |
| 16-15-114-027-0000 | 4516 W JACKSON BLVD | Owned by City | - | RT-4 | 28 WEST GARFIELD PARK | Unverified | - |
| 16-13-404-007-0000 | 2741 W FLOURNOY ST | Owned by City | - | RT-4 | 28 EAST GARFIELD PARK | Partially Verified | 12/28/1979 - |
| 16-13-404-029-0000 | 2734 W LEXINGTON ST | Owned by City | - | RT-4 | 28 EAST GARFIELD PARK | Partially Verified | 5/9/1978 - |
| 16-13-318-016-0000 | 2921 W ARTHINGTON ST | Owned by City | - | RT-4 | 28 EAST GARFIELD PARK | Partially Verified | 5/2/1978 - |
| 16-09-215-003-0000 | 610 N CICERO AVE | Owned by City | - | B3-1 | 28 AUSTIN | Unverified | = = |
| 16-13-309-048-0000 | 3020 W POLK ST | Owned by City | - | RT-4 | 28 EAST GARFIELD PARK | Partially Verified | 7/27/1973 - |
| 16-14-101-026-0000 | 24 S HAMLIN BLVD | Owned by City | - | RM-5 | 28 WEST GARFIELD PARK | Partially Verified | 11/9/1989 - |
| 16-15-131-017-0000 | 508 S KILBOURN AVE | Owned by City | _ | RT-4 | 28 WEST GARFIELD PARK | Partially Verified | 3/19/1987 - |
| 16-09-413-020-0000 | 174 N LEAMINGTON AVE | Owned by City | _ | RS-3 | 28 AUSTIN | Partially Verified | 3,13,130, |
| 16-15-205-017-0000 | 4209 W MONROE ST | Owned by City | | RT-4 | 28 WEST GARFIELD PARK | Partially Verified | 9/16/1987 - |
| 16-15-110-003-0000 | 4506 W ADAMS ST | Owned by City | _ | RT-4 | 28 WEST GARFIELD PARK | Partially Verified | 10/9/2003 - |
| | | | - | B3-3 | | | |
| 16-13-129-035-0000 | 3128 W HARRISON ST | Owned by City | - | | 28 EAST GARFIELD PARK | Partially Verified | 6/30/1971 - |
| 16-13-326-009-0000 | 1123 S ALBANY AVE | Owned by City | - | RT-4 | 28 NORTH LAWNDALE | Unverified | - |
| 16-15-223-004-0000 | 4049 W GLADYS AVE | Owned by City | - | RT-4 | 28 WEST GARFIELD PARK | Partially Verified | 10/3/1973 - |
| 16-13-112-017-0000 | 202 S TROY ST | Owned by City | - | RM-5 | 28 EAST GARFIELD PARK | Partially Verified | 1/24/1969 - |
| 16-14-111-002-0000 | 3853 W GLADYS AVE | Owned by City | - | RM-5 | 28 WEST GARFIELD PARK | Unverified | - |
| 16-15-227-002-0000 | 4057 W VAN BUREN ST | Owned by City | - | RT-4 | 28 WEST GARFIELD PARK | Partially Verified | 2/22/1977 - |
| 16-09-223-041-0000 | 514 N CICERO AVE | Owned by City | - | C2-1 | 28 AUSTIN | Unverified | - |
| 16-10-102-037-0000 | 4700 W HURON ST | Owned by City | - | RS-3 | 28 AUSTIN | Unverified | - |
| 16-15-223-017-0000 | 4015 W GLADYS AVE | Owned by City | - | RT-4 | 28 WEST GARFIELD PARK | Unverified | = = |
| 16-14-219-012-0000 | 318 S CHRISTIANA AVE | Owned by City | - | C2-3 | 28 EAST GARFIELD PARK | Partially Verified | 7/6/1976 - |
| 16-09-412-012-0000 | 215 N LA CROSSE AVE | Owned by City | - | RT-4 | 28 AUSTIN | Unverified | = = |
| 16-09-421-016-0000 | 128 N LECLAIRE AVE | Owned by City | - | RT-4 | 28 AUSTIN | Partially Verified | - |
| 16-13-323-013-0000 | 2828 W FILLMORE ST | Owned by City | - | RT-4 | 28 NORTH LAWNDALE | Partially Verified | 12/29/1975 - |
| 16-09-316-039-0000 | 5414 W WASHINGTON BLVD | Owned by City | - | RS-3 | 28 AUSTIN | Partially Verified | - |
| 16-10-310-017-0000 | 4508 W FULTON ST | Owned by City | _ | M1-2 | 28 WEST GARFIELD PARK | Unverified | _ |
| 16-09-229-037-0000 | 442 N CICERO AVE | Owned by City | | C1-1 | 28 AUSTIN | Unverified | |
| 16-15-113-020-0000 | 4630 W GLADYS AVE | Owned by City | _ | POS-2 | 28 AUSTIN | Partially Verified | |
| | | | - | RT-4 | | | 11/14/1006 |
| 16-15-203-017-0000 | 4056 W MONROE ST | Owned by City | - | | 28 WEST GARFIELD PARK | Partially Verified | 11/14/1986 - |
| 16-15-206-022-0000 | 4103 W MONROE ST | Owned by City | - | RT-4 | 28 WEST GARFIELD PARK | Unverified | |
| 16-15-220-038-0000 | 4316 W VAN BUREN ST | Owned by City | - | RT-4 | 28 WEST GARFIELD PARK | Partially Verified | 6/16/1986 - |
| 16-15-213-025-0000 | 4222 W JACKSON BLVD | Owned by City | - | RT-4 | 28 WEST GARFIELD PARK | Partially Verified | 3/1/1973 - |
| 16-15-227-007-0000 | 4045 W VAN BUREN ST | Owned by City | - | RT-4 | 28 WEST GARFIELD PARK | Partially Verified | 4/21/1982 - |
| 16-13-101-015-0000 | 29 S ALBANY AVE | Owned by City | - | RT-4 | 28 EAST GARFIELD PARK | Partially Verified | 1/27/1976 - |
| 16-13-100-039-0000 | 3124 W MONROE ST | Owned by City | - | RM-5 | 28 EAST GARFIELD PARK | Partially Verified | 5/5/1983 - |
| 16-15-221-041-0000 | 4200 W VAN BUREN ST | Owned by City | - | RT-4 | 28 WEST GARFIELD PARK | Unverified | - |
| 16-13-102-038-0000 | 3041 W FIFTH AVE | Owned by City | _ | C1-2 | 28 EAST GARFIELD PARK | Partially Verified | 3/1/1973 - |
| 16-13-404-001-0000 | 701 S CALIFORNIA AVE | Owned by City | | B3-2 | 28 EAST GARFIELD PARK | Partially Verified | 9/28/1977 - |
| 16-10-103-019-0000 | 4609 W SUPERIOR ST | Owned by City | _ | M1-1 | 28 AUSTIN | Unverified | -,, |
| 16-15-113-011-0000 | 4627 W JACKSON BLVD | Owned by City | | RS-3 | 28 AUSTIN | Partially Verified | |
| | 3122 W FIFTH AVE | | - | C1-3 | | | 8/23/1977 - |
| 16-13-107-042-0000 | | Owned by City | - | | 28 EAST GARFIELD PARK | Partially Verified | |
| 16-13-129-033-0000 | 3132 W HARRISON ST | Owned by City | - | B3-3 | 28 EAST GARFIELD PARK | Partially Verified | 6/30/1971 - |
| 16-15-219-009-0000 | 4033 W JACKSON BLVD | Owned by City | - | RT-4 | 28 WEST GARFIELD PARK | Unverified | - |
| 16-15-203-018-0000 | 4054 W MONROE ST | Owned by City | - | RT-4 | 28 WEST GARFIELD PARK | Partially Verified | - |
| 16-13-326-040-0000 | 3044 W ROOSEVELT RD | Owned by City | - | C1-3 | 28 NORTH LAWNDALE | Partially Verified | 10/10/1974 - |
| 16-14-103-017-0000 | 3854 W WILCOX ST | Owned by City | - | RM-5 | 28 WEST GARFIELD PARK | Partially Verified | 7/6/1976 - |
| 16-13-129-043-0000 | 3104 W HARRISON ST | Owned by City | - | B3-3 | 28 EAST GARFIELD PARK | Partially Verified | 6/30/1971 - |
| 16-15-223-008-0000 | 4039 W GLADYS AVE | Owned by City | - | RT-4 | 28 WEST GARFIELD PARK | Unverified | - |
| 16-13-412-027-0000 | 2701 W POLK ST | Owned by City | - | M1-2 | 28 EAST GARFIELD PARK | Partially Verified | 2/28/1978 - |
| 16-15-210-005-0000 | 4145 W WILCOX ST | Owned by City | - | RT-4 | 28 WEST GARFIELD PARK | Unverified | - |
| 16-09-229-035-0000 | 446 N CICERO AVE | Owned by City | _ | C2-1 | 28 AUSTIN | Unverified | _ |
| 16-13-327-016-0000 | 1141 S WHIPPLE ST | Owned by City | _ | RT-4 | 28 NORTH LAWNDALE | Partially Verified | 11/21/1985 - |
| 16-13-101-001-0000 | 3039 W MADISON ST | Owned by City | | B3-3 | 28 EAST GARFIELD PARK | Unverified | 11/21/1303 |
| | | | _ | PD 30 | 28 NEAR WEST SIDE | | |
| 17-19-213-017-0000 | 1815 W HASTINGS ST | Owned by City | - | | | Partially Verified | 4/22/4000 |
| 16-15-211-013-0000 | 4029 W WILCOX ST | Owned by City | - | RT-4 | 28 WEST GARFIELD PARK | Partially Verified | 1/22/1980 - |
| 16-14-222-002-0000 | 3321 W GLADYS AVE | Owned by City | - | RM-5 | 28 EAST GARFIELD PARK | Unverified | |
| 16-14-112-001-0000 | 3953 W VAN BUREN ST | Owned by City | - | RM-5 | 28 WEST GARFIELD PARK | Partially Verified | 3/26/1974 - |
| 16-13-129-029-0000 | 3142 W HARRISON ST | Owned by City | - | B3-3 | 28 EAST GARFIELD PARK | Partially Verified | 6/30/1971 - |
| 16-16-208-020-0000 | 5821 W ADAMS BLVD | Owned by City | - | POS-1 | 29 AUSTIN | Unverified | - |
| 16-16-221-073-0000 | 508 S CICERO AVE | Owned by City | - | B3-2 | 29 AUSTIN | Verified | 11/14/2001 - |
| 16-05-427-014-0000 | 5846 W CHICAGO AVE | Owned by City | - | B3-2 | 29 AUSTIN | Verified | 1/27/1999 - |
| 16-08-401-021-0000 | 316 N MAYFIELD AVE | Owned by City | - | RS-3 | 29 AUSTIN | Partially Verified | - |
| 16-16-220-002-0000 | 4945 W VAN BUREN ST | Owned by City | - | RS-3 | 29 AUSTIN | Unverified | = = |
| 16-05-228-015-0000 | 5746 W DIVISION ST | Owned by City | - | C1-1 | 29 AUSTIN | Unverified | |
| 16-08-420-024-0000 | 5822 W MADISON ST | Owned by City | _ | PD 828 | 29 AUSTIN | Unverified | _ |
| 16-16-215-079-1003 | 4923 W JACKSON BLVD | Owned by City | _ | RT-4 | 29 AUSTIN | Verified | 3/14/2013 - |
| 16-16-107-031-0000 | 5309 W ADAMS ST | Owned by City | | RS-3 | 29 AUSTIN | Unverified | |
| 16-16-108-010-0000 | 5235 W ADAMS ST | Owned by City | _ | RS-3 | 29 AUSTIN | Unverified | |
| 16-08-405-001-0000 | 5637 W LAKE ST | Owned by City | | B3-2 | 29 AUSTIN | Unverified | |
| 16-08-405-001-0000 | 116 N WALLER AVE | Owned by City | - | RT-4 | 29 AUSTIN 29 AUSTIN | Unverified | _ |
| | | | - | | | | - |
| 16-16-220-011-0000 16-16-221-010-0000 | 4923 W VAN BUREN ST 5070 W HARRISON ST | Owned by City Owned by City | | RS-3 M1-2 | 29 AUSTIN 29 AUSTIN | Unverified Unverified | - |
| | | | - | | | | - |
| 16-16-215-057-0000 | 4852 W GLADYS AVE | Owned by City | - | RS-3 | 29 AUSTIN | Unverified | 0.000.000 |
| 16-05-405-015-0000 | 1107 N MASSASOIT AVE | Owned by City | - | RS-3 | 29 AUSTIN | Verified | 9/25/1996 - |
| 16-05-426-032-0000 | 5930 W CHICAGO AVE | Owned by City | - | C2-2 | 29 AUSTIN | Unverified | - |
| 16-08-405-002-0000 | 5631 W LAKE ST | Owned by City | - | B3-2 | 29 AUSTIN | Unverified | - |
| 16-05-406-015-0000 | 1127 N WALLER AVE | Owned by City | - | RS-3 | 29 AUSTIN | Verified | 6/14/1984 - |
| 16-08-409-008-0000 | 219 N MENARD AVE | Owned by City | - | RS-3 | 29 AUSTIN | Verified | 2/28/1978 - |
| 16-08-410-022-0000 | 212 N PARKSIDE AVE | Owned by City | - | RS-3 | 29 AUSTIN | Verified | 9/26/1973 - |
| 16-16-215-068-0000 | 4824 W GLADYS AVE | Owned by City | - | RS-3 | 29 AUSTIN | Unverified | |
| 16-16-219-034-0000 | 4821 W GLADYS AVE | Owned by City | - | RS-3 | 29 AUSTIN | Unverified | - |
| 16-09-314-019-0000 | 150 N PINE AVE | Owned by City | - | RS-3 | 29 AUSTIN | Unverified | _ |
| 16-08-225-019-0000 | 5800 W LAKE ST | Owned by City | _ | B3-3 | 29 AUSTIN | Unverified | _ |
| 16-05-426-033-0000 | 5928 W CHICAGO AVE | Owned by City | _ | C2-2 | 29 AUSTIN | Verified | 12/17/1981 - |
| 16-16-220-024-0000 | 4825 W VAN BUREN ST | Owned by City | _ | RS-3 | 29 AUSTIN | Verified | 12/20/2017 - |
| 16-16-215-079-1002 | 4923 W JACKSON BLVD | Owned by City | _ | RT-4 | 29 AUSTIN | Verified | 11/15/2011 - |
| | | | - | | | | 11/15/2011 - |
| 16-08-201-005-0000 | 5835 W CHICAGO AVE | Owned by City | | B3-2 | 29 AUSTIN | Unverified | - |
| 16-08-405-003-0000 | 339 N PARKSIDE AVE | Owned by City | - | B3-2 | 29 AUSTIN | Unverified | - |
| 16-16-308-052-0000 | 756 S LARAMIE AVE | Owned by City | - | RS-3 | 29 AUSTIN | Unverified | - |
| 16-16-104-036-0000 | 5301 W MONROE ST | Owned by City | - | RS-3 | 29 AUSTIN | Unverified | - |
| 16-16-106-042-0000 | 5514 W QUINCY ST | Owned by City | - | RS-3 | 29 AUSTIN | Unverified | - |
| 16-05-429-033-0000 | 5704 W CHICAGO AVE | Owned by City | - | B3-2 | 29 AUSTIN | Unverified | - |
| 16-08-201-006-0000 | 5831 W CHICAGO AVE | Owned by City | - | B3-2 | 29 AUSTIN | Unverified | - |
| 16-08-215-009-0000 | 629 N PARKSIDE AVE | Owned by City | - | RT-4 | 29 AUSTIN | Unverified | - |
| 16-17-413-013-0000 | 5736 W ROOSEVELT RD | Owned by City | - | M2-2 | 29 AUSTIN | Verified | 12/14/1998 - |
| 16-16-221-078-0000 | 520 S CICERO AVE | Owned by City | - | B3-2 | 29 AUSTIN | Unverified | |
| 16-16-221-074-0000 | 510 S CICERO AVE | Owned by City | - | B3-2 | 29 AUSTIN | Verified | 10/12/1982 - |
| 16-08-206-016-0000 | 734 N PARKSIDE AVE | Owned by City | - | RT-4 | 29 AUSTIN | Unverified | - |
| 16-08-215-013-0000 | 613 N PARKSIDE AVE | Owned by City | - | RT-4 | 29 AUSTIN | Unverified | |
| | | | | | | | |

| 16-09-318-010-0000 | | | | | | |
|---------------------------------------------------------------------------------------------------------------------------------------------------------------------------------------------------------------------------------------------------------------------------------------------------------------------------------------------------------------------------------------------------------------------------------------------------------------------------------------------------------------------------------------------------------------------------------------------------------------------------------------------------------------------------------------------------------------------------------------------------------------------------------------------------------------------------------------------------------------------------------------------------------------------------------------------------------------------------------------------------------------------------------------------------------------------------------------------------------------------------------------------------------------------------------------------------------------------------------------------------------------------------------------------------------------------------------------------------------------------------------------------------------------------------------------------------------------------------------------------------------------------------------------------------------------------------------------------------------------------------------------------------------------------------------------------------------------------------------------------------------------------------------------------------------------------------------------------------------------------------------------------------------------------|--------------------------------------------------------------------------------------------------------------------------------------------------------------------------------------------------------------------------------------------------------------------------------------------------------------------------------------------------------------------------------------------------------------------------------------------------------------------------------------------------------------------------------------------------------------------------------------------------------------------------------------------------------------------------------------------------------------------------------------------------------------------------------------------------------------------------------------------------------------------------------------------------------------------------------------------------------------------------------------------------------------------------------------------------------------------------------------------------------------------------------------------------------------------------------------------------------------------------------------------------------------------------------------------------------------------------------------------------------------------------------------------------------------------------------------------------------------------------------------------------------------------------------------------------------------------------------------------------------------------------------------------------------------------------------------------------------------------------------------------------------------------------------------------------------------------------------------------------------------------------------------------------------------------------------------------------------------------------------------------------------------------------------------------------------------------------------------------------------------------------------|---------------------------------------------------------------------------------------------------------------------------------------------------------------------------------------------------------------------------------------------------------------------------------------------------------------------------------------------------------------------------------------------------------------------------------------------------------------------------------------------------------------------------------------------------------------------------------------------------------------------------------------------------------------------------------------------------------------------------------------------------------------------------------------------------------------------------------------------------------------------------------------------------------------------------------------------------------------------------------------------------------------------------------------------------------------------------------------------------------------------------------------------------------------------------------------------------------------------------------------------------------------------------------------------------------------------------------------------------------------------------------------------------------------------------------------------------------------------------------------------------------------------------------|---------------------------------------------------------------------------------------------------------------------------------------------------------------------------------------------------------------------------------------------------------------------------------------------------------|--------------------------------------------------------------------------------------------------------------------------------------------------------------------------------------------------------------------------------------------------------------------------------------------------------------------------------------------------------------------------------------------------------------------------------------------------------------------------------------------------------------------------------------------------------------------------------------------------------------------------------------------------------------------------------------------------------------------------------------------------------------------------------------------------------------------------------------------------------------------------------------------------------------------------------------------------------------------------------------------------------------------------------------------------------------------------------------------------------------------------------------------------------------------------------------------------------------------------------------------------------------------------------------------------------------------------------------------------------------------------------------------------------------------------------------------------------------------------------------------------------------------------------------------------------------------------------------------------------------------------------------------------------------------------------------------------------------------------------------------------------------------------------------------------------------------------------------------------------------------------------------------------------------------------------------------------------------------------------------------------------------------------------------------------------------------------------------------------------------------------------|--------------------------------------------------------------------------------------------------------------------------------------------------------------------------------------------------------------------------------------------------------------------------------------------------------------------------------------------------------------------------------------------------------------------------------------------------------------------------------------------------------------------------------------------------------------------------------------------------------------------------------------------------------------------------------------------------------------------------------------------------------------------------------------------------------------------------------------------------------------------------------------------------------------------------------------------------------------------------------------------------------------------------------------------------------------------------------------------------------------------------------------------------------------------------------------------------------------------------------------------------------------------------------------------------------------------------------------------------------------------------------------------------------------------------------------------------------------------------------------------------------------------------------------------------------------------------------------------------------------------------------------------------------------------------------------------------------------------------------------------------------------------------------------------------------------------------------------------------------------------------------------------------------------------------------------------------------------------------------------------------------------------------------------------------------------------------------------------------------------------------------|----------------------------------------------------------|
| | 48 N PINE AVE | Owned by City - | RT-4 | 29 AUSTIN | Unverified - | - |
| 16-05-426-034-0000 | 5926 W CHICAGO AVE | Owned by City - | C2-2 | 29 AUSTIN | Verified | 12/17/1981 - |
| 16-08-421-022-0000 | 5728 W MADISON ST | Owned by City - | PD 828 | 29 AUSTIN | Unverified - | - |
| 16-08-405-030-0000 | 327 N PARKSIDE AVE | Owned by City - | RS-3 | 29 AUSTIN | Unverified - | - |
| 16-16-114-028-0000 | 5524 W VAN BUREN ST | Owned by City - | RT-4 | 29 AUSTIN | Unverified - | = |
| 16-08-422-026-0000 | 5666 W MADISON ST | Owned by City - | PD 828 | 29 AUSTIN | Unverified - | - |
| 16-08-422-036-0000 | 5678 W MADISON ST | Owned by City - | PD 828 | 29 AUSTIN | Unverified - | = |
| 16-09-314-016-0000 | 158 N PINE AVE | Owned by City - | RT-4 | 29 AUSTIN | Unverified - | - |
| 16-09-314-012-0000 | 5517 W WEST END AVE | Owned by City - | RT-4 | 29 AUSTIN | Unverified - | - |
| 16-05-401-021-0000 | 1150 N MAYFIELD AVE | Owned by City - | RS-3 | 29 AUSTIN | Unverified - | _ |
| 13-32-309-022-0000 | 1738 N MERRIMAC AVE | Owned by City - | RS-3 | 29 AUSTIN | Unverified - | _ |
| 16-16-221-079-0000 | 522 S CICERO AVE | Owned by City - | B3-2 | 29 AUSTIN | Partially Verified - | _ |
| 16-08-415-048-1001 | 132 N WALLER AVE | Owned by City - | RT-4 | 29 AUSTIN | Unverified - | _ |
| 16-16-108-034-0000 | 204 S LARAMIE AVE | Owned by City - | B3-2 | 29 AUSTIN | Partially Verified | 3/12/1982 - |
| 16-16-220-077-0000 | 422 S CICERO AVE | Owned by City - | B3-2 | 29 AUSTIN | Unverified - | -,, |
| 16-08-421-021-0000 | 5730 W MADISON ST | Owned by City - | PD 828 | 29 AUSTIN | Unverified - | _ |
| 16-17-409-018-0000 | 1114 S MASON AVE | Owned by City - | RS-3 | 29 AUSTIN | Unverified - | _ |
| 16-08-421-023-0000 | 5722 W MADISON ST | Owned by City - | PD 828 | 29 AUSTIN | Unverified - | _ |
| 16-09-319-013-0000 | 27 N PINE AVE | Owned by City - | RS-3 | 29 AUSTIN | Unverified - | _ |
| 16-08-422-023-0000 | 5672 W MADISON ST | Owned by City - | PD 828 | 29 AUSTIN | Unverified - | _ |
| 16-16-120-002-0000 | 515 S CENTRAL AVE | Owned by City - | RT-4 | 29 AUSTIN | Partially Verified | 1/14/1986 - |
| 16-16-221-076-0000 | 512 S CICERO AVE | Owned by City - | B3-2 | 29 AUSTIN | Partially Verified | 3/18/1981 - |
| 16-16-303-042-0000 | 5555 W LEXINGTON ST | Owned by City - | M1-2 | 29 AUSTIN | Unverified - | 3/10/1301 |
| 16-08-422-025-0000 | 5668 W MADISON ST | Owned by City - | PD 828 | 29 AUSTIN | Unverified - | |
| 16-08-214-015-0000 | 627 N WALLER AVE | Owned by City - | RS-3 | 29 AUSTIN | Unverified - | _ |
| 16-16-100-030-0000 | 5534 W MONROE ST | Owned by City - | RS-3 | 29 AUSTIN | Unverified - | _ |
| 16-16-122-026-0000 | 5210 W HARRISON ST | | RS-3 | 29 AUSTIN | Partially Verified | 4/15/1915 - |
| 16-08-420-046-0000 | 5810 W MADISON ST | Owned by City - Owned by City - | PD 828 | 29 AUSTIN | Unverified - | 4/13/1913 - |
| | 5423 W HARRISON ST | | | | | 4/12/1976 - |
| 16-16-301-008-0000 | | Owned by city | C1-2 | 29 AUSTIN | Partially Verified | |
| 16-08-420-047-0000 | 5800 W MADISON ST | Owned by City - | PD 828 | 29 AUSTIN | Partially Verified Partially Verified - | 12/21/2006 - |
| 16-08-416-034-0000 16-08-420-025-0000 | 5677 W WEST END AVE 5812 W MADISON ST | Owned by City - Owned by City - | RT-4 PD 828 | 29 AUSTIN 29 AUSTIN | Partially Verified - Unverified - | - |
| | | | | | | - |
| 16-08-422-024-0000 | 5670 W MADISON ST | Owned by City - | PD 828 | 29 AUSTIN | Unverified - | = |
| 16-05-401-020-0000 | 1152 N MAYFIELD AVE | Owned by City - | RS-3 | 29 AUSTIN | Unverified - | - |
| 16-02-315-030-0000 | 5942 W CORTLAND ST | Owned by City - | RS-3 | 29 AUSTIN | Unverified - | - |
| 13-21-215-040-0000 | 3804 N CICERO AVE | Owned by City - | B3-1 | 30 PORTAGE PARK | Unverified - | - |
| 13-21-231-027-0000 | 3624 N CICERO AVE | Owned by City - | B3-1 | 30 PORTAGE PARK | Unverified - | - |
| 13-26-123-012-0000 | 2829 N PULASKI RD | Owned by City - | M1-1 | 30 AVONDALE | Unverified - | - |
| 13-21-215-041-0000 | 3800 N CICERO AVE | Owned by City - | B3-1 | 30 PORTAGE PARK | Unverified - | - |
| 13-22-320-047-0000 | 3200 N KILPATRICK AVE | Owned by City - | M1-1 | 30 PORTAGE PARK | Unverified - | - |
| 13-23-303-011-0000 | 3540 N AVONDALE AVE | Owned by City - | RS-3 | 30 AVONDALE | Unverified - | - |
| 13-23-303-010-0000 | 3546 N AVONDALE AVE | Owned by City - | RS-3 | 30 AVONDALE | Unverified - | - |
| 13-22-422-014-0000 | 3345 N KEDVALE AVE | Owned by City - | RS-3 | 30 IRVING PARK | Verified | 4/22/2014 - |
| 13-22-114-009-0000 | 3705 N CICERO AVE | Owned by City - | B3-1 | 30 PORTAGE PARK | Unverified - | = |
| 13-22-114-011-0000 | 4750 W WAVELAND AVE | Owned by City - | B3-1 | 30 PORTAGE PARK | Unverified - | - |
| 13-29-207-045-0000 | 3145 N PARKSIDE AVE | Owned by City - | B1-1 | 31 BELMONT CRAGIN | Unverified - | - |
| 14-30-302-008-0000 | 2762 N CLYBOURN AVE | Owned by City - | PD 728 | 32 LINCOLN PARK | Unverified - | - |
| 17-20-302-005-0000 | 1719 N ASHLAND AVE | Owned by City Y | M1-2 | 32 WEST TOWN | Partially Verified - | - |
| 17-20-302-001-0000 | 1715 N ASHLAND AVE | Owned by City Y | M1-2 | 32 WEST TOWN | Partially Verified - | - |
| 13-26-408-031-0000 | 2603 N MILWAUKEE AVE | Owned by City - | B3-3 | 32 LOGAN SQUARE | Unverified - | - |
| 14-29-311-001-0000 | 2533 N ASHLAND AVE | Owned by City - | B3-2 | 32 LINCOLN PARK | Unverified - | - |
| 17-20-302-043-0000 | 1717 N ASHLAND AVE | Owned by City Y | M1-2 | 32 WEST TOWN | Partially Verified - | - |
| 13-25-314-057-0000 | 3131 W LOGAN BLVD | Owned by City - | B3-3 | 32 LOGAN SQUARE | Verified | 6/18/2008 - |
| 13-25-314-058-0000 | 2550 N MILWAUKEE AVE | Owned by City - | B3-3 | 32 LOGAN SQUARE | Partially Verified - | - |
| | | | | | | |
| 14-31-112-001-0000 | 2346 W PALMER ST | Owned by City - | RT-4 | 32 LOGAN SQUARE | Partially Verified - | - |
| 14-31-112-001-0000 | 2346 W PALMER ST | | | | | - |
| 14-31-112-001-0000 13-24-402-002-0000 | | Owned by City - | RT-4 POS-1 RS-3 | 32 LOGAN SQUARE 33 AVONDALE 33 AVONDALE | Unverified - | - - - |
| 14-31-112-001-0000 13-24-402-002-0000 16-12-111-008-0000 | 2346 W PALMER ST 2554 W BELMONT AVE 3012 N ALBANY AVE | Owned by City - Owned by City - | POS-1 RS-3 | 33 AVONDALE 33 AVONDALE | Unverified - Unverified - | - - - |
| 14-31-112-001-0000 13-24-402-002-0000 | 2346 W PALMER ST 2554 W BELMONT AVE | Owned by City - Owned by City - Owned by City - | POS-1 RS-3 RM-5 | 33 AVONDALE 33 AVONDALE 33 ALBANY PARK | Unverified - | - - - |
| 14-31-112-001-0000 13-24-402-002-0000 16-12-111-008-0000 13-12-316-033-0000 | 2346 W PALMER ST 2554 W BELMONT AVE 3012 N ALBANY AVE 4815 N SACRAMENTO AVE 915 W 120TH ST | Owned by City - Owned by City - Owned by City - Owned by City - | POS-1 RS-3 RM-5 PMD 10 | 33 AVONDALE 33 AVONDALE 33 ALBANY PARK 34 WEST PULLMAN | Unverified - Unverified - Unverified - Unverified - | - - - - |
| 14-31-112-001-0000 13-24-402-002-0000 16-12-111-008-0000 13-12-316-033-0000 25-29-203-002-0000 | 2346 W PALMER ST 2554 W BELMONT AVE 3012 N ALBANY AVE 4815 N SACRAMENTO AVE | Owned by City - | POS-1 RS-3 RM-5 | 33 AVONDALE 33 AVONDALE 33 ALBANY PARK | Unverified - Unverified - Unverified - | - - - - 5/7/1984 - |
| 14-31-112-001-0000 13-24-402-002-0000 16-12-111-008-0000 13-12-316-033-0000 25-29-203-002-0000 25-29-209-047-0000 | 2346 W PALMER ST 2554 W BELMONT AVE 3012 N ALBANY AVE 4815 N SACRAMENTO AVE 915 W 120TH ST 12130 5 GREEN ST 11934 S UNION AVE | Owned by City - | POS-1 RS-3 RM-5 PMD 10 PMD 10 | 33 AVONDALE 33 AVONDALE 33 ALBANY PARK 34 WEST PULLMAN 34 WEST PULLMAN | Unverified - Unverified - Unverified - Unverified - Unverified - Verified | 5/7/1984 - |
| 14-31-112-001-0000 13-24-402-002-0000 16-12-111-008-0000 13-12-316-033-0000 25-29-203-002-0000 25-29-209-047-0000 25-28-101-033-0000 | 2346 W PALMER ST 2554 W BELMONT AVE 3012 N ALBANY AVE 4815 N SACRAMENTO AVE 915 W 120TH ST 12130 S GREEN ST | Owned by City - | POS-1 RS-3 RM-5 PMD 10 PMD 10 RS-3 | 33 AVONDALE 33 AVONDALE 33 ALBANY PARK 34 WEST PULLMAN 34 WEST PULLMAN 34 WEST PULLMAN | Unverified - Unverified - Unverified - Unverified - Unverified - | 5/7/1984 - - 11/30/1982 - |
| 14-31-112-001-0000 13-24-402-002-0000 16-12-111-008-0000 13-12-316-033-0000 25-29-203-002-0000 25-29-209-047-0000 25-28-101-033-0000 25-16-206-036-0000 | 2346 W PALMER ST 2554 W BELMONT AVE 3012 N ALBANY AVE 4815 N SACRAMENTO AVE 915 W 120TH ST 12130 S GREEN ST 11934 S UNION AVE 334 W 104TH PL | Owned by City | POS-1 RS-3 RM-5 PMD 10 PMD 10 RS-3 RS-2 | 33 AVONDALE 33 AVONDALE 33 ALBANY PARK 34 WEST PULLMAN 34 WEST PULLMAN 34 WEST PULLMAN 34 WEST PULLMAN | Unverified - Unverified - Unverified - Unverified - Unverified - Verified Partially Verified - | - |
| 1431-112-001-0000 13-24-402-002-0000 16-12-111-008-0000 13-12-316-033-0000 25-29-209-047-0000 25-28-101-033-0000 25-16-206-036-0000 25-21-426-001-0000 | 2346 W PALMER ST 2554 W BELMONT AVE 3012 N ALBANY AVE 4815 N SACRAMENTO AVE 915 W 120TH ST 12130 5 GREEN ST 11934 S UNION AVE 334 W 104TH PL 147 W 118TH ST 12137 5 HALSTED ST | Owned by City - Owned by City Y Owned by City Y | POS-1 RS-3 RM-5 PMD 10 PMD 10 RS-3 RS-2 RS-3 | 33 AVONDALE 33 AVONDALE 33 ALBANY PARK 34 WEST PULLMAN | Unverified - Unverified - Unverified - Unverified - Unverified - Verified - Verified - Verified - Verified - Verified - Verified - | - 11/30/1982 - 7/10/2002 - |
| 14-31-112-001-0000 13-24-402-002-0000 16-12-111-108-0000 13-12-316-033-0000 25-29-203-002-0000 25-29-203-002-0000 25-28-101-033-0000 25-16-206-036-0000 25-21-16-015-0000 25-21-16-015-0000 | 2346 W PALMER ST 2554 W BELMONT AVE 3012 N ALBANY AVE 4815 N SACRAMENTO AVE 915 W 120TH ST 12130 S GREEN ST 11934 S UNION AVE 334 W 104TH PL 147 W 118TH ST 12137 S HALSTED ST 11119 S ASHLAND AVE | Owned by City | POS-1 RS-3 RM-5 PMD 10 PMD 10 RS-3 RS-2 RS-3 C1-1 RT-4 | 33 AVONDALE 33 AVONDALE 33 ALBANY PARK 34 WEST PULLMAN 34 WEST PULLMAN 34 WEST PULLMAN 34 ROSELAND 34 WEST PULLMAN 34 WORGAN PARK | Unverified - Unverified - Unverified - Unverified - Unverified - Verified Partially Verified Verified Verified Verified Verified | 11/30/1982 - 7/10/2002 - 6/2/2010 - |
| 1431-112-001-0000 13-24-402-002-0000 16-12-111-008-0000 13-12-316-033-0000 25-29-203-002-0000 25-28-101-033-0000 25-16-206-036-0000 25-28-116-015-0000 25-28-116-015-0000 25-21-204-007-0000 25-21-204-007-0000 | 2346 W PALMER ST 2554 W BELMONT AVE 3012 N ALBANY AVE 4815 N SACRAMENTO AVE 915 W 120TH ST 12130 S GREEN ST 11934 S UNION AVE 334 W 104TH PL 147 W 118TH ST 12137 S HALSTED ST 11119 S ASHLAND AVE 321 W 111TH PL | Owned by City | POS-1 RS-3 RM-5 PMD 10 PMD 10 RS-3 RS-2 RS-3 C1-1 RT-4 | 33 AVONDALE 33 AVONDALE 33 ALBANY PARK 34 WEST PULLMAN 34 WEST PULLMAN 34 WEST PULLMAN 34 ROSELAND 34 WEST PULLMAN 34 WEST PULLMAN 34 WEST PULLMAN 34 WEST PULLMAN 34 MOSEAAN PARK 34 ROSELAND | Unverified - Unverified - Unverified - Unverified - Unverified - Verified - Verified - Verified Verified Verified Verified Verified Verified | - 11/30/1982 - 7/10/2002 - |
| 14-31-112-001-0000 13-24-402-002-0000 13-12-402-002-0000 13-12-316-033-0000 25-29-203-002-0000 25-29-203-047-0000 25-28-101-033-0000 25-16-206-036-0000 25-28-116-015-0000 25-28-116-015-0000 25-28-116-015-0000 25-29-204-007-0000 25-29-204-007-0000 25-29-204-007-0000 | 2346 W PALMER ST 2554 W BELMONT AVE 3012 N A LBANY AVE 4815 N SACRAMENTO AVE 915 W 120TH ST 12130 5 GREEN ST 11934 S UNION AVE 334 W 104TH PL 147 W 118TH ST 12137 5 HALSTED ST 11119 5 ASHLAND AVE 321 W 111TH PL 850 W 122ND ST | Owned by City | POS-1 RS-3 RM-5 PMD 10 PMD 10 RS-3 RS-2 RS-3 C1-1 RT-4 RS-3 PMD 10 | 33 AVONDALE 33 AVONDALE 33 ALBANY PARK 34 WEST PULLMAN | Unverified - Unverified - Unverified - Unverified - Unverified - Verified Partially Verified Verified Verified Verified Verified | 11/30/1982 - 7/10/2002 - 6/2/2010 - |
| 14-31-112-001-0000 13-24-402-002-0000 13-12-402-002-0000 13-12-316-033-0000 25-29-203-002-0000 25-29-209-047-0000 25-18-101-033-0000 25-14-26-001-0000 25-21-16-015-0000 25-19-204-007-0000 25-21-204-007-0000 25-29-209-036-0000 25-16-423-021-0000 | 2346 W PALMER ST 2554 W BELMONT AVE 3012 N ALBANY AVE 4815 N SACRAMENTO AVE 915 W 120TH ST 12130 S GREEN ST 11934 S UNION AVE 334 W 104TH PL 147 W 118TH ST 12137 5 HALSTED ST 11119 S ASHLAND AVE 321 W 111TH PL 850 W 122ND ST 342 W 110TH PL | Owned by City | POS-1 RS-3 RM-5 PMD 10 PMD 10 RS-3 RS-2 RS-3 C1-1 RT-4 RS-3 PMD 10 RS-3 | 33 AVONDALE 33 AVONDALE 33 ALBANY PARK 34 WEST PULLMAN 34 WEST PULLMAN 34 ROSELAND 34 WEST PULLMAN 34 ROSELAND 34 WEST PULLMAN 34 WEST PULLMAN 34 WEST PULLMAN 34 WEST PULLMAN 34 MORGAN PARK 34 ROSELAND 34 WEST PULLMAN 34 ROSELAND | Unverified - Unverified - Unverified - Unverified - Unverified - Verified Partially Verified Verified Verified Verified Verified Unverified - Unverified - Unverified - | - 11/30/1982 - 7/10/2002 - 6/2/2010 - |
| 14-31-112-001-0000 13-24-402-002-0000 13-12-402-002-0000 13-12-316-033-0000 25-29-203-002-0000 25-29-203-047-0000 25-28-101-033-0000 25-16-206-036-0000 25-28-116-015-0000 25-28-116-015-0000 25-28-116-015-0000 25-29-204-007-0000 25-29-204-007-0000 25-29-204-007-0000 | 2346 W PALMER ST 2554 W BELMONT AVE 3012 N A LBANY AVE 4815 N SACRAMENTO AVE 915 W 120TH ST 12130 5 GREEN ST 11934 S UNION AVE 334 W 104TH PL 147 W 118TH ST 12137 5 HALSTED ST 11119 5 ASHLAND AVE 321 W 111TH PL 850 W 122ND ST | Owned by City | POS-1 RS-3 RM-5 PMD 10 PMD 10 RS-3 RS-2 RS-3 C1-1 RT-4 RS-3 PMD 10 | 33 AVONDALE 33 AVONDALE 33 ALBANY PARK 34 WEST PULLMAN | Unverified - Unverified - Unverified - Unverified - Unverified - Verified - | - 11/30/1982 - 7/10/2002 - 6/2/2010 - |
| 14-31-112-001-0000 13-24-402-002-0000 16-12-111-008-0000 13-12-316-033-0000 25-29-209-047-0000 25-28-101-033-0000 25-16-206-036-0000 25-28-116-015-0000 25-28-116-015-0000 25-29-209-036-0000 25-21-204-007-0000 25-21-204-007-0000 25-21-204-007-0000 25-21-204-007-0000 25-21-204-007-0000 | 2346 W PALMER ST 2554 W BELMONT AVE 3012 N ALBANY AVE 4815 N SACRAMENTO AVE 915 W 120TH ST 12130 S GREEN ST 11934 S UNION AVE 334 W 104TH PL 147 W 118TH ST 12137 S HALSTED ST 11119 S ASHLAND AVE 321 W 111TH PL 850 W 122ND ST 342 W 110TH PL | Owned by City | POS-1 RS-3 RM-5 PMD 10 PMD 10 RS-3 RS-2 RS-3 C1-1 RT-4 RS-3 PMD 10 | 33 AVONDALE 33 AVONDALE 33 ALBANY PARK 34 WEST PULLMAN 34 WEST PULLMAN 34 WEST PULLMAN 34 ROSELAND 34 WEST PULLMAN 34 WEST PULLMAN 34 WEST PULLMAN 34 MORGAN PARK 34 ROSELAND 34 WEST PULLMAN 34 ROSELAND 34 WEST PULLMAN 34 ROSELAND 34 WEST PULLMAN | Unverified - Unverified - Unverified - Unverified - Unverified - Verified - Verified - Verified - Verified - Verified - Verified - Unverified - Unverified - Unverified - Unverified - Unverified - Unverified - | - 11/30/1982 - 7/10/2002 - 6/2/2010 - |
| 14-31-112-001-0000 13-24-402-002-0000 13-12-402-002-0000 13-12-316-033-0000 25-29-203-002-0000 25-28-101-033-0000 25-28-101-033-0000 25-12-46-001-0000 25-28-116-015-0000 25-28-116-015-0000 25-28-116-015-0000 25-29-209-036-0000 25-16-423-021-0000 25-29-209-036-0000 25-16-423-021-0000 25-29-210-004-00000 25-28-110-038-0000 | 2346 W PALMER ST 2554 W BELMONT AVE 3012 N A LBANY AVE 4815 N SACRAMENTO AVE 915 W 120TH ST 12130 5 GREEN ST 11934 S UNION AVE 334 W 104TH PL 147 W 118TH ST 12137 S HALSTED ST 11119 S ASHLAND AVE 321 W 111TH PL 850 W 122ND ST 342 W 110TH PL 12111 S GREEN ST 640 W 120TH ST | Owned by City | POS-1 RS-3 RM-5 PMD 10 PMD 10 RS-3 RS-2 RS-3 C1-1 RT-4 RS-3 PMD 10 RS-3 PMD 10 RT-4 | 33 AVONDALE 33 AVONDALE 33 ALBANY PARK 34 WEST PULLMAN 34 WEST PULLMAN 34 ROSELAND 34 WEST PULLMAN 34 ROSELAND 34 WEST PULLMAN | Unverified - Unverified - Unverified - Unverified - Unverified - Verified - Unverified - | - 11/30/1982 - 7/10/2002 - 6/2/2010 - |
| 14-31-112-001-0000 13-24-402-002-0000 13-12-402-002-0000 13-12-316-033-0000 25-29-203-002-0000 25-29-209-047-0000 25-28-101-033-0000 25-14-26-001-0000 25-19-204-007-0000 25-19-204-007-0000 25-21-104-007-0000 25-29-209-036-0000 25-28-107-038-0000 25-28-107-038-0000 25-28-107-038-0000 | 2346 W PALMER ST 2554 W BELMONT AVE 3012 N ALBANY AVE 4815 N SACRAMENTO AVE 915 W 120TH ST 12130 S GREEN ST 11934 S UNION AVE 334 W 104TH PL 147 W 118TH ST 12137 S HALSTED ST 11119 S ASHLAND AVE 321 W 111TH PL 850 W 122ND ST 342 W 110TH PL 12111 S GREEN ST 640 W 120TH ST | Owned by City | POS-1 RS-3 RM-5 PMD 10 PMD 10 RS-3 RS-2 RS-3 C1-1 RT-4 RS-3 PMD 10 RS-3 PMD 10 RS-3 | 33 AVONDALE 33 AVONDALE 34 AVONDALE 34 WEST PULLMAN 34 WEST PULLMAN 34 ROSELAND 34 WEST PULLMAN 34 ROSELAND 34 WEST PULLMAN 34 MORGAN PARK 34 ROSELAND 34 WEST PULLMAN 34 WEST PULLMAN 34 WEST PULLMAN 34 ROSELAND 34 WEST PULLMAN 34 WEST PULLMAN 34 WEST PULLMAN 34 WEST PULLMAN | Unverified - Unverified - Unverified - Unverified - Unverified - Verified - Partially Verified - Verified - Verified - Verified - Unverified - | - 11/30/1982 - 7/10/2002 - 6/2/2010 - |
| 14-31-112-001-0000 13-24-402-002-0000 16-12-111-008-0000 13-12-316-033-0000 25-29-209-047-0000 25-28-101-033-0000 25-16-206-036-0000 25-28-116-015-0000 25-28-116-015-0000 25-29-209-036-0000 25-29-209-036-0000 25-28-102-038-0000 25-28-102-038-0000 25-28-107-030-0000 25-28-107-030-0000 | 2346 W PALMER ST 2554 W BELMONT AVE 3012 N ALBANY AVE 4815 N SACRAMENTO AVE 915 W 120TH ST 12130 5 GREEN ST 11934 S UNION AVE 334 W 104TH PL 147 W 118TH ST 12137 S HALSTEO ST 11119 S ASHLAND AVE 321 W 111TH PL 850 W 122ND ST 342 W 110TH PL 12111 5 GREEN ST 640 W 120TH ST 11198 S STEWART AVE 12020 S LOWE AVE | Owned by City | POS-1 RS-3 RM-5 PMD 10 PMD 10 RS-3 RS-2 RS-3 C1-1 RT-4 RS-3 PMD 10 RS-3 PMD 10 RT-4 RS-3 | 33 AVONDALE 33 AVONDALE 33 ALBANY PARK 34 WEST PULLMAN 34 WEST PULLMAN 34 WEST PULLMAN 34 ROSELAND 34 WEST PULLMAN 34 MORGAN PARK 34 ROSELAND 34 WEST PULLMAN | Unverified - Unverified - Unverified - Unverified - Unverified - Verified - Verified - Verified - Verified - Verified - Verified - Unverified - | - 11/30/1982 - 7/10/2002 - 6/2/2010 - |
| 14-31-112-001-0000 13-24-402-002-0000 13-12-402-002-0000 13-12-316-033-0000 25-29-203-002-0000 25-28-101-033-0000 25-12-20-047-0000 25-28-101-033-0000 25-28-116-015-0000 25-28-116-015-0000 25-28-116-015-0000 25-29-209-036-0000 25-28-101-0407-00000 25-28-101-040-00000 25-28-101-040-000000000000000000000000000000 | 2346 W PALMER ST 2554 W BELMONT AVE 3012 N ALBANY AVE 4815 N SACRAMENTO AVE 915 W 120TH ST 12130 5 GREEN ST 11934 S UNION AVE 334 W 104TH PL 147 W 118TH ST 12137 S HALSTED ST 11119 S ASHLAND AVE 321 W 111TH PL 850 W 122ND ST 342 W 110TH PL 12111 5 GREEN ST 6410 W 120TH ST 11928 S STEWART AVE 12020 S LOWE AVE | Owned by City | POS-1 RS-3 RM-5 PMD 10 PMD 10 RS-3 RS-2 RS-3 C1-1 RT-4 RS-3 PMD 10 RS-3 PMD 10 RS-3 RS-3 RS-3 | 33 AVONDALE 33 AVONDALE 33 ALBANY PARK 34 WEST PULLMAN 34 WEST PULLMAN 34 ROSELAND 34 WEST PULLMAN | Unverified - Unverified - Unverified - Unverified - Unverified - Verified - Verified - Verified - Verified - Verified - Verified - Unverified - | 11/30/1982 - 7/10/2002 - 6/2/2010 - 5/24/2013 - |
| 14-31-112-001-0000 13-24-402-002-0000 16-12-111-008-0000 13-12-316-033-0000 25-29-203-002-0000 25-28-101-033-0000 25-18-206-036-0000 25-21-426-001-0000 25-28-116-015-0000 25-21-204-007-0000 25-21-204-007-0000 25-21-204-007-0000 25-28-110-013-0000 25-28-110-013-0000 25-28-110-030-0000 25-28-110-030-0000 25-28-110-030-0000 25-28-110-030-0000 25-28-110-030-0000 25-28-110-030-0000 25-28-110-030-0000 25-28-110-030-0000 25-28-110-030-0000 25-28-110-030-0000 | 2346 W PALMER ST 2554 W BELMONT AVE 3012 N ALBANY AVE 4815 N SACRAMENTO AVE 915 W 120TH ST 12130 S GREEN ST 11934 S UNION AVE 334 W 104TH PL 147 W 118TH ST 12137 S HALSTED ST 11119 S ASHLAND AVE 321 W 111TH PL 850 W 122ND ST 342 W 110TH PL 12111 S GREEN ST 640 W 120TH ST 11928 S STEWART AVE 12020 S LOWE AVE 12014 S LOWE AVE | Owned by City | POS-1 RS-3 RM-5 PMD 10 PMD 10 RS-3 RS-2 RS-3 CT-1 RT-4 RS-3 PMD 10 RS-3 PMD 10 RS-3 RS-3 RS-3 RS-3 RS-3 | 33 AVONDALE 33 AVONDALE 33 ALBANY PARK 34 WEST PULLMAN 34 WEST PULLMAN 34 ROSELAND 34 WEST PULLMAN 34 ROSELAND 34 WEST PULLMAN 34 MORGAN PARK 34 ROSELAND 34 WEST PULLMAN 34 ROSELAND 34 WEST PULLMAN 34 ROSELAND | Unverified - Unverified - Unverified - Unverified - Unverified - Verified - Verified - Verified - Verified - Verified - Verified - Unverified - | 11/30/1982 - 7/10/2002 - 6/2/2010 - 5/24/2013 - |
| 14-31-112-001-0000 13-24-402-002-0000 13-12-402-002-0000 13-12-316-033-0000 25-29-203-002-0000 25-28-101-033-0000 25-18-01-033-0000 25-18-10-033-0000 25-18-10-0000 25-28-116-015-0000 25-28-116-015-0000 25-29-209-036-0000 25-18-423-021-0000 25-28-107-030-0000 25-28-107-030-0000 25-28-107-030-0000 25-28-107-030-0000 25-28-107-030-0000 25-28-110-43-0000 25-28-110-43-0000 25-28-110-43-0000 25-16-215-017-0000 25-16-215-017-0000 | 2346 W PALMER ST 2554 W BELMONT AVE 3012 N ALBANY AVE 4815 N SACRAMENTO AVE 915 W 120TH ST 12130 5 GREEN ST 11934 S UNION AVE 334 W 104TH PL 147 W 118TH ST 12137 S HALSTED ST 11119 S ASHLAND AVE 321 W 111TH PL 850 W 122ND ST 342 W 110TH PL 12111 5 GREEN ST 640 W 120TH ST 11928 S STEWART AVE 12020 S LOWE AVE 12014 S LOWE AVE 10538 5 PERRY AVE 10555 P SPERY AVE 311 W 106TH PL | Owned by City | POS-1 RS-3 RM-5 PMD 10 PMD 10 RS-3 RS-2 RS-3 C1-1 RT-4 RS-3 PMD 10 RT-4 RS-3 RS-3 RS-3 RS-3 RS-3 RS-3 RS-3 RS-3 | 33 AVONDALE 33 AVONDALE 33 ALBANY PARK 34 WEST PULLMAN 34 WEST PULLMAN 34 ROSELAND 34 WEST PULLMAN 34 ROSELAND 34 WEST PULLMAN 34 ROSELAND 34 ROSELAND 34 ROSELAND | Unverified - Unverified - Unverified - Unverified - Unverified - Verified - Verified - Verified - Verified - Verified - Verified - Unverified - | 11/30/1982 - 7/10/2002 - 6/2/2010 - 5/24/2013 - |
| 14-31-112-001-0000 13-24-402-002-0000 13-12-316-033-0000 25-29-203-002-0000 25-28-101-033-0000 25-28-101-033-0000 25-28-101-033-0000 25-28-116-015-0000 25-28-116-015-0000 25-28-209-036-0000 25-28-209-036-0000 25-28-102-038-0000 25-28-102-038-0000 25-28-110-030-0000 25-28-110-030-0000 25-28-110-030-0000 25-28-110-030-0000 25-28-110-030-0000 25-28-110-031-00000 25-28-110-031-00000 25-28-110-031-00000 25-28-110-031-00000 25-28-110-031-00000 25-28-110-031-00000 25-28-110-031-00000 25-28-110-031-00000 25-28-110-031-00000 | 2346 W PALMER ST 2554 W BELMONT AVE 3012 N ALBANY AVE 4815 N SACRAMENTO AVE 915 W 120TH ST 12130 5 GREEN ST 11934 S UNION AVE 334 W 104TH PL 147 W 118TH ST 12137 S HALSTED ST 11119 S ASHLAND AVE 321 W 111TH PL 850 W 122ND ST 342 W 110TH PL 12111 5 GREEN ST 640 W 120TH ST 11928 S STEWART AVE 12020 S LOWE AVE 12014 S LOWE AVE 12038 S PERRY AVE | Owned by City | POS-1 RS-3 RM-5 PMD 10 PMD 10 RS-3 RS-2 RS-3 PMD 10 RS-3 PMD 10 RT-4 RS-3 RS-3 RS-3 RS-3 RS-3 RS-3 RS-3 | 33 AVONDALE 33 AVONDALE 33 ALBANY PARK 34 WEST PULLMAN 34 WEST PULLMAN 34 ROSELAND 34 WEST PULLMAN 34 ROSELAND | Unverified - Unverified - Unverified - Unverified - Unverified - Verified - Verified - Verified - Verified - Verified - Verified - Unverified - | 11/30/1982 - 7/10/2002 - 6/2/2010 - 5/24/2013 - |
| 14-31-112-001-0000 13-24-402-002-0000 13-12-316-033-0000 25-29-203-002-0000 25-28-101-033-0000 25-28-101-033-0000 25-28-101-033-0000 25-28-116-015-0000 25-28-116-015-0000 25-28-209-036-0000 25-28-209-036-0000 25-28-102-038-0000 25-28-102-038-0000 25-28-110-030-0000 25-28-110-030-0000 25-28-110-030-0000 25-28-110-030-0000 25-28-110-030-0000 25-16-211-030-0000 25-16-211-030-0000 25-16-211-030-0000 25-16-211-030-0000 25-16-211-030-0000 25-16-211-030-0000 25-16-211-030-0000 25-16-211-030-0000 25-16-211-030-0000 25-16-211-030-0000 25-16-211-030-0000 25-16-211-030-0000 25-16-211-030-0000 25-16-211-030-0000 25-16-211-030-0000 | 2346 W PALMER ST 2554 W BELMONT AVE 3012 N ALBANY AVE 4815 N SACRAMENTO AVE 915 W 120TH ST 12130 5 GREEN ST 11934 S UNION AVE 334 W 104TH PL 147 W 118TH ST 12137 5 HALSTED ST 11119 S ASHLAND AVE 321 W 111TH PL 850 W 122ND ST 342 W 110TH PL 12111 5 GREEN ST 640 W 120TH ST 11928 S STEWART AVE 12020 S LOWE AVE 12014 S LOWE AVE 12038 S PERRY AVE 10555 S PERRY AVE 311 W 106TH PL 342 W 109TH ST 11340 S STEWART AVE | Owned by City | POS-1 RS-3 RM-5 PMD 10 PMD 10 RS-3 RS-2 RS-3 PMD 10 RS-3 PMD 10 RT-4 RS-3 RS-3 RS-3 RS-3 RS-3 RS-3 RS-3 RS-3 | 33 AVONDALE 33 AVONDALE 33 ALBANY PARK 34 WEST PULLMAN 34 WEST PULLMAN 34 ROSELAND 34 WEST PULLMAN 34 ROSELAND 34 ROSELAND 34 ROSELAND 34 ROSELAND 34 ROSELAND | Unverified - Unverified - Unverified - Unverified - Unverified - Verified - Verified - Verified - Verified - Verified - Verified - Unverified - | 11/30/1982 - 7/10/2002 - 6/2/2010 - 5/24/2013 - |
| 14-31-112-001-0000 13-24-402-002-0000 13-12-316-033-0000 25-29-203-002-0000 25-28-101-033-0000 25-28-101-033-0000 25-28-101-033-0000 25-28-116-015-0000 25-28-116-015-0000 25-29-209-036-0000 25-28-102-038-0000 25-28-102-038-0000 25-28-102-038-0000 25-28-102-038-0000 25-28-102-038-0000 25-28-102-038-0000 25-28-102-038-0000 25-28-102-038-0000 25-28-102-038-0000 25-28-102-038-0000 25-28-102-038-0000 25-28-102-038-0000 25-28-102-038-0000 25-28-102-038-0000 25-28-102-038-0000 25-28-102-038-0000 25-28-102-038-0000 25-28-102-038-0000 25-28-102-038-0000 25-28-102-038-0000 25-28-102-038-0000 25-28-102-038-0000 25-28-102-038-0000 25-28-102-038-0000 25-28-102-038-0000 25-28-102-038-0000 25-28-102-038-0000 | 2346 W PALMER ST 2554 W BELMONT AVE 3012 N ALBANY AVE 4815 N SACRAMENTO AVE 915 W 120TH ST 12130 S GREEN ST 11934 S UNION AVE 334 W 104TH PL 147 W 118TH ST 12137 S HALSTED ST 11119 S ASHLAND AVE 321 W 111TH PL 850 W 122ND ST 342 W 110TH PL 12111 S GREEN ST 640 W 120TH ST 11928 S STEWART AVE 12020 S LOWE AVE 12014 S LOWE AVE 10538 S PERRY AVE 10555 S PERRY AVE 131 W 106TH PL 342 W 109TH ST | Owned by City | POS-1 RS-3 RM-5 PMD 10 PMD 10 RS-3 RS-2 RS-3 C1-1 RT-4 RS-3 PMD 10 RS-3 PMD 10 RS-3 RS-3 RS-3 RS-3 RS-3 RS-3 RS-3 RS-3 | 33 AVONDALE 33 AVONDALE 33 ALBANY PARK 34 WEST PULLMAN 34 WEST PULLMAN 34 ROSELAND 34 WEST PULLMAN 34 ROSELAND 34 WEST PULLMAN 34 MORGAN PARK 34 ROSELAND 34 WEST PULLMAN 34 ROSELAND 34 ROSELAND 34 ROSELAND 34 ROSELAND | Unverified - Unverified - Unverified - Unverified - Unverified - Verified - Verified - Verified - Verified - Verified - Verified - Unverified - | 11/30/1982 - 7/10/2002 - 6/2/2010 - 5/24/2013 - |
| 14-31-112-001-0000 13-24-402-002-0000 13-12-4102-002-0000 13-12-316-033-0000 25-29-203-002-0000 25-28-101-033-0000 25-28-101-033-0000 25-28-101-033-0000 25-28-116-015-0000 25-28-116-015-0000 25-28-116-015-0000 25-29-209-036-0000 25-28-102-004-0000 25-28-107-030-0000 25-28-107-030-0000 25-28-107-030-0000 25-28-107-030-0000 25-28-110-043-0000 25-28-110-043-0000 25-16-215-017-0000 25-16-215-017-0000 25-16-217-018-0000 25-16-117-018-0000 25-16-117-018-0000 25-16-117-018-0000 25-11-113-0027-00000 25-21-113-0027-00000 | 2346 W PALMER ST 2554 W BELMONT AVE 3012 N ALBANY AVE 4815 N SACRAMENTO AVE 915 W 120TH ST 12130 5 GREEN ST 11934 S UNION AVE 334 W 104TH PL 147 W 118TH ST 12137 S HALSTED ST 11119 S ASHLAND AVE 321 W 111TH PL 850 W 122ND ST 342 W 110TH PL 12111 5 GREEN ST 640 W 120TH ST 11928 S STEWART AVE 12020 S LOWE AVE 12038 S PERRY AVE 10555 S PERRY AVE 311 W 105TH PL 342 W 105TH PL 342 W 105TH PL 342 W 105TH ST 11405 S STEWART AVE | Owned by City | POS-1 RS-3 RM-5 PMD 10 PMD 10 RS-3 RS-2 RS-3 PMD 10 RT-4 RS-3 PMD 10 RT-4 RS-3 RS-3 RS-3 RS-3 RS-3 RS-3 RS-3 RS-2 RS-3 RS-2 RS-3 RS-2 | 33 AVONDALE 33 AVONDALE 33 ALBANY PARK 34 WEST PULLMAN 34 WEST PULLMAN 34 ROSELAND 34 WEST PULLMAN 34 ROSELAND | Unverified - Unverified - Unverified - Unverified - Unverified - Verified - Verified - Verified - Verified - Verified - Verified - Unverified - | 11/30/1982 - 7/10/2002 - 6/2/2010 - 5/24/2013 - |
| 14-31-112-001-0000 13-24-402-002-0000 13-12-316-033-0000 25-29-203-002-0000 25-28-101-033-0000 25-28-101-033-0000 25-28-101-033-0000 25-28-101-033-0000 25-28-116-015-0000 25-28-116-015-0000 25-28-116-015-0000 25-29-209-036-0000 25-28-102-038-0000 25-28-102-038-0000 25-28-101-030-0000 25-28-110-030-0000 25-28-110-030-0000 25-28-110-030-0000 25-28-110-030-0000 25-28-110-030-0000 25-28-110-030-0000 25-28-110-030-0000 25-28-110-030-0000 25-28-110-030-0000 25-28-110-030-0000 25-21-130-00000 25-21-130-000000 25-21-130-0000000 25-21-130-002-00000 25-21-130-002-00000 25-21-130-00000000000000000000000000000000 | 2346 W PALMER ST 2554 W BELMONT AVE 3012 N ALBANY AVE 4815 N SACRAMENTO AVE 915 W 120TH ST 12130 5 GREEN ST 11934 S UNION AVE 334 W 104TH PL 147 W 118TH ST 12137 5 HALSTED ST 11119 5 ASHLAND AVE 321 W 111TH PL 850 W 122ND ST 342 W 110TH PL 12111 5 GREEN ST 640 W 120TH ST 11928 S STEWART AVE 12020 5 LOWE AVE 12014 S LOWE AVE 12014 S LOWE AVE 10538 5 PERRY AVE 311 W 105TH PL 342 W 109TH ST 11340 5 STEWART AVE 11405 S NORMAL AVE 1419 W 113TH PL | Owned by City | POS-1 RS-3 RM-5 PMD 10 PMD 10 RS-3 RS-2 RS-3 PMD 10 RS-3 PMD 10 RS-3 RS-3 RS-3 RS-3 RS-3 RS-3 RS-3 RS-2 RS-3 RS-2 RS-3 | 33 AVONDALE 33 AVONDALE 33 AVONDALE 34 AVONDALE 34 WEST PULLMAN 34 ROSELAND | Unverified - Unverified - Unverified - Unverified - Unverified - Verified - Unverified - | 11/30/1982 - 7/10/2002 - 6/2/2010 - 5/24/2013 - |
| 14-31-112-001-0000 13-24-402-002-0000 13-12-4102-002-0000 13-12-316-033-0000 25-29-203-002-0000 25-28-101-033-0000 25-12-86-001-0000 25-18-10-10-0000 25-18-10-10-10-0000 25-18-10-10-10-0000 25-18-10-10-10-0000 25-18-10-10-10-0000 25-18-10-10-10-10-10-10-10-10-10-10-10-10-10- | 2346 W PALMER ST 2554 W BELMONT AVE 3012 N ALBANY AVE 4815 N SACRAMENTO AVE 915 W 120TH ST 12130 5 GREEN ST 11934 S UNION AVE 334 W 104TH PL 147 W 118TH ST 12137 S HALSTED ST 11119 S ASHLAND AVE 321 W 111TH PL 850 W 122ND ST 342 W 110TH PL 12111 5 GREEN ST 640 W 120TH ST 11928 S STEWART AVE 12020 S LOWE AVE 12038 S PERRY AVE 10555 S PERRY AVE 311 W 105TH PL 342 W 105TH ST 11340 S STEWART AVE 11140 S S STEWART AVE 11410 S S S TEWART AVE 11410 S S S GLENROY AVE 327 W 109TH ST | Owned by City | POS-1 RS-3 RM-5 PMD 10 PMD 10 RS-3 RS-2 RS-3 PMD 10 RT-4 RS-3 PMD 10 RT-4 RS-3 RS-3 RS-3 RS-3 RS-3 RS-3 RS-2 RS-3 RS-2 RS-2 RS-3 RS-2 RS-3 | 33 AVONDALE 33 AVONDALE 33 ALBANY PARK 34 WEST PULLMAN 34 WEST PULLMAN 34 ROSELAND 34 WEST PULLMAN 34 ROSELAND 35 WEST PULLMAN 36 MORGAN PARK 37 ROSELAND 38 WEST PULLMAN 39 WEST PULLMAN 30 WEST PULLMAN 30 WEST PULLMAN 31 WEST PULLMAN 32 WEST PULLMAN 33 WEST PULLMAN 34 WEST PULLMAN 34 WEST PULLMAN 35 WEST PULLMAN 36 WEST PULLMAN 37 WEST PULLMAN 38 WEST PULLMAN 39 WEST PULLMAN 30 WEST PULLMAN 30 WEST PULLMAN 31 WEST PULLMAN 32 WEST PULLMAN 33 ROSELAND 34 ROSELAND | Unverified - Unverified - Unverified - Unverified - Unverified - Verified - Verified - Verified - Verified - Verified - Verified - Unverified - | 11/30/1982 - 7/10/2002 - 6/2/2010 - 5/24/2013 - |
| 14-31-112-001-0000 13-24-402-002-0000 13-12-316-033-0000 25-29-203-002-0000 25-28-101-033-0000 25-28-101-033-0000 25-28-101-033-0000 25-28-116-015-0000 25-28-116-015-0000 25-29-209-036-0000 25-29-209-036-0000 25-28-102-038-0000 25-28-102-038-0000 25-28-101-030-0000 25-28-101-030-0000 25-28-110-030-0000 25-28-110-030-0000 25-28-110-030-0000 25-28-110-030-0000 25-28-110-030-0000 25-28-110-030-0000 25-28-110-030-0000 25-16-215-017-00000 25-16-215-017-00000 25-16-215-017-00000 25-16-115-017-00000 25-11-130-002-00000 25-21-130-002-00000 25-21-130-002-00000 25-16-415-012-00000 25-16-415-012-000000 25-16-415-012-000000 25-16-415-012-000000000000000000000000000000000 | 2346 W PALMER ST 2554 W BELMONT AVE 3012 N ALBANY AVE 4815 N SACRAMENTO AVE 915 W 120TH ST 12130 S GREEN ST 11934 S UNION AVE 334 W 104TH PL 147 W 118TH ST 12137 S HALSTED ST 11119 S ASHLAND AVE 321 W 111TH PL 850 W 122ND ST 342 W 10TH PL 12111 S GREEN ST 640 W 120TH ST 11928 S STEWART AVE 12020 S LOWE AVE 12014 S LOWE AVE 12014 S LOWE AVE 10538 S PERRY AVE 311 W 106TH PL 342 W 109TH ST 11340 S STEWART AVE 11405 S NORMAL AVE 1419 W 113TH PL 10757 S GLENROY AVE 327 W 109TH ST | Owned by City | POS-1 RS-3 RM-5 PMD 10 PMD 10 RS-3 RS-2 RS-3 PMD 10 RS-3 PMD 10 RS-3 RS-3 RS-3 RS-3 RS-3 RS-3 RS-3 RS-2 RS-3 RS-2 RS-3 | 33 AVONDALE 33 AVONDALE 33 AVONDALE 34 WEST PULLMAN 34 WEST PULLMAN 34 ROSELAND 34 WEST PULLMAN 34 ROSELAND 35 WEST PULLMAN 36 MORGAN PARK 37 ROSELAND 38 WEST PULLMAN 39 WEST PULLMAN 30 WEST PULLMAN 30 WEST PULLMAN 31 WEST PULLMAN 32 WEST PULLMAN 33 WEST PULLMAN 34 WEST PULLMAN 34 WEST PULLMAN 35 WEST PULLMAN 36 WEST PULLMAN 37 WEST PULLMAN 38 WEST PULLMAN 39 WEST PULLMAN 30 WEST PULLMAN 30 WEST PULLMAN 31 WEST PULLMAN 32 WEST PULLMAN 33 WEST PULLMAN 34 WEST PULLMAN 34 ROSELAND 35 ROSELAND 36 ROSELAND 37 ROSELAND 38 MORGAN PARK 39 MORGAN PARK 31 MORGAN PARK 31 ROSELAND 31 ROSELAND 31 ROSELAND 32 ROSELAND 33 ROSELAND 34 ROSELAND | Unverified - Unverified - Unverified - Unverified - Unverified - Verified - Partially Verified - Verified - Verified - Verified - Verified - Unverified - | 11/30/1982 - 7/10/2002 - 6/2/2010 - 5/24/2013 - |
| 14-31-112-001-0000 13-24-402-002-0000 13-12-4102-002-0000 13-12-316-033-0000 25-29-203-002-0000 25-28-101-033-0000 25-12-86-001-0000 25-18-10-10-0000 25-18-10-10-10-0000 25-18-10-10-10-0000 25-18-10-10-10-0000 25-18-10-10-10-0000 25-18-10-10-10-10-10-10-10-10-10-10-10-10-10- | 2346 W PALMER ST 2554 W BELMONT AVE 3012 N ALBANY AVE 4815 N SACRAMENTO AVE 915 W 120TH ST 12130 5 GREEN ST 11934 S UNION AVE 334 W 104TH PL 147 W 118TH ST 12137 S HALSTED ST 11119 S ASHLAND AVE 321 W 111TH PL 850 W 122ND ST 342 W 110TH PL 12111 5 GREEN ST 640 W 120TH ST 11928 S STEWART AVE 12020 S LOWE AVE 12038 S PERRY AVE 10555 S PERRY AVE 311 W 105TH PL 342 W 105TH ST 11340 S STEWART AVE 11140 S S STEWART AVE 11410 S S S TEWART AVE 11410 S S S GLENROY AVE 327 W 109TH ST | Owned by City | POS-1 RS-3 RM-5 PMD 10 PMD 10 RS-3 RS-2 RS-3 PMD 10 RS-3 PMD 10 RS-3 PMD 10 RS-3 RS-3 RS-3 RS-3 RS-2 RS-2 RS-2 RS-3 RS-2 RS-3 RS-3 RS-2 RS-3 RS-3 RS-2 RS-3 RS-3 RS-3 RS-3 RS-3 RS-3 RS-3 RS-3 | 33 AVONDALE 33 AVONDALE 33 AVONDALE 34 AVONDALE 34 AVONDALE 34 MEST PULLMAN 34 WEST PULLMAN 36 WEST PULLMAN 37 WEST PULLMAN 38 WEST PULLMAN 39 WEST PULLMAN 30 WEST PULLMAN 30 WEST PULLMAN 31 WEST PULLMAN 32 WEST PULLMAN 34 WEST PULLMAN 34 ROSELAND | Unverified - Unverified - Unverified - Unverified - Unverified - Verified - Verified - Verified - Verified - Verified - Verified - Unverified - | 11/30/1982 - 7/10/2002 - 6/2/2010 - 5/24/2013 - |
| 14-31-112-001-0000 13-24-402-002-0000 13-12-4102-002-0000 13-12-316-033-0000 25-29-203-002-0000 25-28-101-033-0000 25-12-86-001-0000 25-18-10-1033-0000 25-18-10-1033-0000 25-18-10-1033-0000 25-18-10-1033-0000 25-18-10-10-10000 25-29-209-036-0000 25-18-10-040-0000 25-28-102-004-0000 25-28-107-030-0000 25-28-107-030-0000 25-28-103-030-0000 25-28-103-030-0000 25-28-103-030-0000 25-28-103-030-0000 25-28-103-030-0000 25-18-10-10-10-10-10-10-10-10-10-10-10-10-10- | 2346 W PALMER ST 2554 W BELMONT AVE 3012 N ALBANY AVE 4815 N SACRAMENTO AVE 915 W 120TH ST 12130 5 GREEN ST 11934 S UNION AVE 334 W 104TH PL 147 W 118TH ST 12137 S HALSTED ST 11119 S ASHLAND AVE 321 W 111TH PL 850 W 122ND ST 342 W 110TH PL 12111 5 GREEN ST 640 W 120TH ST 11928 S STEWART AVE 12020 S LOWE AVE 12038 S PERRY AVE 10555 S PERRY AVE 311 W 105TH PL 342 W 105TH ST 11440 S STEWART AVE 11455 S NORMAL AVE 1419 W 113TH PL 10757 S GLENROY AVE 327 W 105TH ST 10917 S WENTWORTH AVE 29 W 112TH ST 10840 S BISHOP ST | Owned by City | POS-1 RS-3 RM-5 PMD 10 PMD 10 RS-3 RS-2 RS-3 RS-2 RS-3 PMD 10 RT-4 RS-3 PMD 10 RT-4 RS-3 RS-3 RS-3 RS-3 RS-3 RS-2 RS-3 RS-2 RS-2 RS-2 RS-2 RS-2 RS-2 RS-2 RS-3 RS-3 RS-3 RS-3 RS-3 RS-3 RS-3 RS-3 | 33 AVONDALE 33 AVONDALE 33 ALBANY PARK 34 WEST PULLMAN 34 WEST PULLMAN 34 ROSELAND 34 WEST PULLMAN 34 ROSELAND 35 WEST PULLMAN 36 MORGAN PARK 37 ROSELAND 38 WEST PULLMAN 39 WEST PULLMAN 30 WEST PULLMAN 30 WEST PULLMAN 31 WEST PULLMAN 32 WEST PULLMAN 33 WEST PULLMAN 34 WEST PULLMAN 34 WEST PULLMAN 36 WEST PULLMAN 37 WEST PULLMAN 38 ROSELAND 39 ROSELAND 30 ROSELAND 31 ROSELAND 31 ROSELAND 32 ROSELAND 33 ROSELAND 34 ROSELAND 34 ROSELAND 35 ROSELAND 36 ROSELAND 37 ROSELAND 38 ROSELAND 39 ROSELAND 31 ROSELAND 31 ROSELAND 31 ROSELAND 32 ROSELAND 33 ROSELAND 34 ROSELAND 35 ROSELAND 36 ROSELAND 37 ROSELAND 38 ROSELAND 38 ROSELAND 39 ROSELAND 31 ROSELAND 31 ROSELAND 31 ROSELAND 32 ROSELAND 33 ROSELAND 34 ROSELAND 34 ROSELAND 35 ROSELAND 36 ROSELAND 37 ROSELAND 38 ROSELAND 38 ROSELAND | Unverified - Unverified - Unverified - Unverified - Unverified - Verified - Partially Verified - Verified - Verified - Verified - Verified - Unverified - | 11/30/1982 - 7/10/2002 - 6/2/2010 - 5/24/2013 - |
| 14-31-112-001-0000 13-24-402-002-0000 13-12-316-033-0000 25-29-203-002-0000 25-28-101-038-0000 25-28-101-038-0000 25-28-101-038-0000 25-28-101-038-0000 25-28-116-015-0000 25-28-116-015-0000 25-29-209-036-0000 25-28-102-0000 25-28-102-0000 25-28-102-038-0000 25-28-102-038-0000 25-28-102-038-0000 25-28-101-038-0000 25-28-101-038-0000 25-28-110-038-0000 25-28-110-038-0000 25-28-110-038-0000 25-28-110-038-0000 25-28-110-038-0000 25-28-110-038-0000 25-28-110-038-0000 25-16-217-018-0000 25-16-217-018-0000 25-16-217-018-0000 25-16-117-018-0000 25-16-117-018-0000 25-16-117-018-0000 25-11-130-001000 25-11-130-001000 25-11-130-001000 25-11-130-001000 25-11-130-001000 25-11-130-001000 25-11-130-001000 25-11-130-001000 25-11-130-001000 25-11-130-001000 25-11-130-0010000 25-11-130-001000 25-11-130-001000 25-11-130-001000 25-11-130-001000 | 2346 W PALMER ST 2554 W BELMONT AVE 3012 N ALBANY AVE 4815 N SACRAMENTO AVE 915 W 120TH ST 12130 S GREEN ST 11934 S UNION AVE 334 W 104TH PL 147 W 118TH ST 12137 S HALSTED ST 11119 S ASHLAND AVE 321 W 111TH PL 850 W 122ND ST 342 W 110TH PL 12111 S GREEN ST 640 W 120TH ST 11928 S STEWART AVE 12020 S LOWE AVE 12014 S LOWE AVE 12014 S LOWE AVE 12014 S LOWE AVE 111340 S STEWART AVE 11410 S NORTH NE 11410 S STEWART AVE 11410 S SIGNOP ST 11411 S STEWART AVE 11410 S STEWART AVE 11411 S ST | Owned by City | POS-1 RS-3 RM-5 PMD 10 PMD 10 RS-3 RS-2 RS-3 C1-1 RT-4 RS-3 PMD 10 RS-3 PMD 10 RS-3 PMD 10 RS-3 RS-3 RS-3 RS-3 RS-3 RS-3 RS-2 RS-2 RS-2 RS-2 RS-2 RS-2 RS-2 RS-3 RS-3 RS-3 RS-3 RS-3 RS-3 RS-3 RS-3 | 33 AVONDALE 33 AVONDALE 33 AVONDALE 34 WEST PULLMAN 34 WEST PULLMAN 34 ROSELAND 34 WEST PULLMAN 34 ROSELAND 35 WEST PULLMAN 36 MORGAN PARK 37 ROSELAND 38 WEST PULLMAN 39 WEST PULLMAN 30 WEST PULLMAN 30 WEST PULLMAN 31 WEST PULLMAN 32 WEST PULLMAN 33 WEST PULLMAN 34 WEST PULLMAN 34 WEST PULLMAN 35 WEST PULLMAN 36 WEST PULLMAN 37 WEST PULLMAN 38 WEST PULLMAN 39 WEST PULLMAN 30 WEST PULLMAN 30 WEST PULLMAN 31 WEST PULLMAN 32 WEST PULLMAN 33 ROSELAND 34 ROSELAND 34 ROSELAND 35 ROSELAND 36 ROSELAND 37 ROSELAND 38 ROSELAND 39 ROSELAND 30 ROSELAND 31 ROSELAND 31 ROSELAND 32 ROSELAND 33 ROSELAND 34 ROSELAND 34 ROSELAND 35 ROSELAND 36 ROSELAND 37 ROSELAND 38 ROSELAND 39 ROSELAND 30 ROSELAND 31 ROSELAND 31 ROSELAND 32 ROSELAND 33 ROSELAND 34 ROSELAND 34 ROSELAND | Unverified Unverified Unverified Unverified Unverified Verified Verified Verified Verified Verified Verified Unverified U | 11/30/1982 - 7/10/2002 - 6/2/2010 - 5/24/2013 - |
| 14-31-112-001-0000 13-24-402-002-0000 13-12-4102-002-0000 13-12-316-033-0000 25-29-203-002-0000 25-28-101-033-0000 25-28-101-033-0000 25-28-101-033-0000 25-28-116-015-0000 25-28-116-015-0000 25-29-209-036-0000 25-29-209-036-0000 25-28-102-030-0000 25-28-102-030-0000 25-28-102-030-0000 25-28-107-030-0000 25-28-110-030-0000 25-28-110-030-0000 25-28-110-030-0000 25-28-110-030-0000 25-28-110-030-0000 25-28-110-030-0000 25-16-217-018-0000 25-16-217-018-0000 25-16-217-018-0000 25-16-217-018-0000 25-16-217-018-0000 25-16-217-018-0000 25-16-217-018-0000 25-16-217-018-0000 25-16-217-018-0000 25-16-217-018-0000 25-16-217-018-0000 25-16-217-018-0000 25-16-217-018-0000 25-16-217-018-0000 25-16-217-018-0000 25-16-217-018-0000 25-16-217-018-0000 25-16-415-012-0000 25-16-415-012-0000 25-16-415-012-0000 25-16-417-005-0000 25-16-417-005-0000 25-16-423-027-0000 25-16-423-027-0000 25-16-423-027-0000 | 2346 W PALMER ST 2554 W BELMONT AVE 3012 N ALBANY AVE 4815 N SACRAMENTO AVE 915 W 120TH ST 12130 5 GREEN ST 11934 S UNION AVE 334 W 104TH PL 147 W 118TH ST 12137 5 HALSTED ST 11119 5 ASHLAND AVE 321 W 111TH PL 850 W 122ND ST 342 W 110TH PL 12111 5 GREEN ST 640 W 120TH ST 11928 S STEWART AVE 12020 S LOWE AVE 12014 S LOWE AVE 12014 S LOWE AVE 10538 S PERRY AVE 10555 S PERRY AVE 311 W 106TH PL 342 W 109TH ST 11340 S STEWART AVE 11405 S NORMAL AVE 1419 W 113TH PL 10757 S GLENROY AVE 327 W 109TH ST 10917 S WENTWORTH AVE 29 W 112TH ST 10840 S BISHOP ST 328 W 110TH PL 253 W 110TH PL | Owned by City | POS-1 RS-3 RM-5 PMD 10 PMD 10 RS-3 RS-2 RS-3 PMD 10 RS-3 PMD 10 RS-3 PMD 10 RT-4 RS-3 RS-3 RS-3 RS-2 RS-2 RS-2 RS-2 RS-2 RS-2 RS-2 RS-2 | 33 AVONDALE 33 AVONDALE 33 AVONDALE 34 AVONDALE 34 AVONDALE 34 MEST PULLMAN 34 WEST PULLMAN 36 WEST PULLMAN 37 WEST PULLMAN 38 WEST PULLMAN 39 WEST PULLMAN 30 WEST PULLMAN 30 WEST PULLMAN 31 WEST PULLMAN 32 WEST PULLMAN 34 WEST PULLMAN 34 WEST PULLMAN 34 WEST PULLMAN 35 WEST PULLMAN 36 WEST PULLMAN 37 WEST PULLMAN 38 WEST PULLMAN 39 WEST PULLMAN 30 WEST PULLMAN 30 WEST PULLMAN 31 WEST PULLMAN 32 WEST PULLMAN 34 WEST PULLMAN 34 ROSELAND 34 ROSELAND 34 MORGAN PARK 34 MORGAN PARK 34 ROSELAND | Unverified Unverified Unverified Unverified Unverified Verified Verified Verified Verified Verified Unverified | 11/30/1982 - 7/10/2002 - 6/2/2010 - 5/24/2013 - |
| 14-31-112-001-0000 13-24-402-002-0000 13-12-316-033-0000 25-29-203-002-0000 25-28-101-033-0000 25-28-101-033-0000 25-28-101-033-0000 25-28-101-035-0000 25-28-101-035-0000 25-28-101-035-0000 25-28-101-035-0000 25-28-101-035-0000 25-28-101-035-0000 25-28-101-035-0000 25-28-101-035-0000 25-28-101-035-0000 25-28-101-035-0000 25-28-101-035-0000 25-28-101-035-0000 25-28-101-035-0000 25-28-101-035-0000 25-28-101-035-0000 25-101-035-0000 25-101-035-0000 25-101-035-00000 25-101-035-00000 25-101-035-00000 25-101-035-00000 25-101-035-000000 25-101-035-000000 25-101-035-0000000 25-101-035-000000000000000000000000000000 | 2346 W PALMER ST 2554 W BELMONT AVE 3012 N ALBANY AVE 4815 N SACRAMENTO AVE 915 W 120TH ST 12130 S GREEN ST 11934 S UNION AVE 334 W 104TH PL 147 W 118TH ST 12137 S HALSTED ST 11119 S ASHLAND AVE 321 W 111TH PL 850 W 122ND ST 342 W 110TH PL 12111 S GREEN ST 640 W 120TH ST 11298 S STEWART AVE 12020 S LOWE AVE 12014 S LOWE AVE 12014 S LOWE AVE 10538 S PERRY AVE 10555 S PERRY AVE 111340 S STEWART AVE 11405 S STEWART AVE 119 W 113TH PL 10757 S GLENROY AVE 327 W 109TH ST 10940 S BISHOP ST 328 W 110TH PL 253 W 110TH PL 253 W 110TH PL | Owned by City | POS-1 RS-3 RM-5 PMD 10 PMD 10 RS-3 RS-2 RS-3 RS-3 PMD 10 RT-4 RS-3 PMD 10 RT-4 RS-3 RS-3 RS-3 RS-3 RS-3 RS-2 RS-2 RS-2 RS-2 RS-2 RS-2 RS-2 RS-2 | 33 AVONDALE 33 AVONDALE 33 ALBANY PARK 34 WEST PULLMAN 34 WEST PULLMAN 34 WEST PULLMAN 34 ROSELAND 34 WEST PULLMAN 34 ROSELAND 36 ROSELAND 37 ROSELAND 38 ROSELAND 39 ROSELAND 31 ROSELAND 31 ROSELAND 31 ROSELAND 32 ROSELAND 33 ROSELAND 34 ROSELAND 34 ROSELAND 35 ROSELAND 36 ROSELAND 37 ROSELAND 38 ROSELAND 39 ROSELAND 30 ROSELAND 31 ROSELAND 31 ROSELAND | Unverified Unverified Unverified Unverified Unverified Verified Verified Verified Verified Unverified Unverifi | 11/30/1982 - 7/10/2002 - 6/2/2010 - 5/24/2013 - |
| 14-31-112-001-0000 13-24-402-002-0000 13-12-316-033-0000 25-29-203-002-0000 25-28-101-033-0000 25-28-101-033-0000 25-28-101-033-0000 25-28-101-033-0000 25-28-116-015-0000 25-28-116-015-0000 25-28-116-015-0000 25-29-209-036-0000 25-28-102-0000 25-28-102-038-0000 25-28-102-038-0000 25-28-102-038-0000 25-28-102-038-0000 25-28-102-038-0000 25-28-110-030-0000 25-28-110-030-0000 25-28-110-030-0000 25-28-110-030-0000 25-16-215-017-0000 25-16-215-017-0000 25-16-215-017-0000 25-16-11-030-0000 25-21-113-002-00000 25-21-113-002-00000 25-21-113-002-00000 25-21-113-012-000000 25-21-113-012-0000000000000000000000000000 | 2346 W PALMER ST 2554 W BELMONT AVE 3012 N ALBANY AVE 4815 N SACRAMENTO AVE 915 W 120TH ST 12130 S GREEN ST 11934 S UNION AVE 334 W 104TH PL 147 W 118TH ST 12137 S HALSTED ST 11119 S ASHLAND AVE 321 W 111TH PL 850 W 122ND ST 342 W 110TH PL 12111 S GREEN ST 640 W 120TH ST 11928 S STEWART AVE 12020 S LOWE AVE 12014 S LOWE AVE 12014 S LOWE AVE 12014 S LOWE AVE 11340 S STEWART AVE 11410 S NORMAL AVE 1419 W 113TH PL 10757 S GLENROY AVE 327 W 109TH ST 10917 S WENTWORTH AVE 29 W 112TH ST 10840 S BISHOP ST 328 W 110TH PL 253 W 110TH FT 1419 W 111TH FT 1419 NORTH ST 1419 W 111TH FT 1640 S BISHOP ST 328 W 110TH FT 1419 W 110TH ST | Owned by City | POS-1 RS-3 RM-5 PMD 10 PMD 10 RS-3 RS-2 RS-3 PMD 10 RT-4 RS-3 PMD 10 RT-4 RS-3 RS-3 RS-3 RS-3 RS-3 RS-3 RS-2 RS-2 RS-4 RS-3 RS-3 RS-3 RS-3 RS-3 RS-3 RS-3 RS-3 | 33 AVONDALE 33 AVONDALE 33 AVONDALE 34 AVONDALE 34 AVONDALE 34 AVONDALE 34 WEST PULLMAN 34 ROSELAND 36 ROSELAND 37 ROSELAND 38 ROSELAND 39 ROSELAND 39 ROSELAND 30 ROSELAND 31 ROSELAND 31 ROSELAND 32 ROSELAND 34 ROSELAND 36 ROSELAND 36 ROSELAND | Unverified Unverified Unverified Unverified Unverified Verified Verified Verified Verified Verified Unverified | 11/30/1982 - 7/10/2002 - 6/2/2010 - 5/24/2013 - |
| 14-31-112-001-0000 13-24-402-002-0000 13-12-4102-002-0000 13-12-316-033-0000 25-29-203-002-0000 25-28-101-033-0000 25-16-206-036-0000 25-28-101-033-0000 25-28-116-015-0000 25-28-116-015-0000 25-29-209-036-0000 25-28-102-038-0000 25-28-102-038-0000 25-28-102-038-0000 25-28-107-030-0000 25-28-110-030-0000 25-28-110-030-0000 25-28-110-030-0000 25-28-110-030-0000 25-28-110-030-0000 25-28-110-030-0000 25-16-214-041-0000 25-16-214-041-0000 25-16-214-041-0000 25-16-214-041-0000 25-16-215-017-0000 25-16-130-00000 25-11-300-00000 25-11-300-00000 25-11-300-00000 25-11-300-000000 25-16-415-012-00000 25-16-415-012-00000 25-16-415-012-00000 25-16-415-012-00000 25-16-415-012-00000 25-16-415-012-00000 25-16-415-012-00000 25-16-415-012-00000 25-16-415-012-00000 25-16-415-012-00000 25-16-415-012-00000 25-16-415-012-00000 25-16-415-012-00000 25-16-415-012-00000 25-16-206-00900000 25-16-500-0000000000000000000000000000000 | 2346 W PALMER ST 2554 W BELMONT AVE 3012 N ALBANY AVE 4815 N SACRAMENTO AVE 915 W 120TH ST 12130 5 GREEN ST 11934 S UNION AVE 334 W 104TH PL 147 W 118TH ST 12137 5 HALSTED ST 11119 5 ASHLAND AVE 321 W 111TH PL 850 W 122ND ST 342 W 110TH PL 12111 5 GREEN ST 640 W 120TH ST 11928 S STEWART AVE 12020 S LOWE AVE 12014 S LOWE AVE 12014 S LOWE AVE 12014 S LOWE AVE 10555 S PERRY AVE 311 W 106TH PL 342 W 109TH ST 11340 S STEWART AVE 11405 S NORMAL AVE 1419 W 113TH PL 10757 S GLENROY AVE 327 W 109TH ST 10917 S WENTWORTH AVE 29 W 112TH ST 10840 S BISHOP ST 328 W 110TH PL 253 W 110TH PL 253 W 110TH ST 1419 W 110TH ST 330 W 105TH ST 1419 W 110TH ST 348 W 105TH ST | Owned by City | POS-1 RS-3 RM-5 PMD 10 PMD 10 RS-3 RS-2 RS-3 PMD 10 RS-3 PMD 10 RT-4 RS-3 PMD 10 RT-4 RS-3 RS-2 RS-2 RS-2 RS-2 RS-2 RS-2 RS-2 RS-2 | 33 AVONDALE 33 AVONDALE 33 AVONDALE 34 AVONDALE 34 AVONDALE 34 AVONDALE 34 WEST PULLMAN 34 ROSELAND 34 ROSELAND 34 ROSELAND 34 MORGAN PARK 34 MORGAN PARK 34 ROSELAND | Unverified Unverified Unverified Unverified Verified Verified Verified Verified Verified Verified Unverified U | 11/30/1982 - 7/10/2002 - 6/2/2010 - 5/24/2013 - |
| 14-31-112-001-0000 13-24-402-002-0000 13-12-316-033-0000 25-29-203-002-0000 25-29-209-047-0000 25-28-101-033-0000 25-28-101-033-0000 25-28-101-035-0000 25-28-116-015-0000 25-28-116-015-0000 25-29-209-036-0000 25-28-102-038-0000 25-28-102-038-0000 25-28-102-038-0000 25-28-102-038-0000 25-28-102-038-0000 25-28-110-030-0000 25-28-110-030-0000 25-28-110-030-0000 25-28-110-030-0000 25-28-110-030-0000 25-28-110-030-0000 25-11-302-00000 25-16-215-017-0000 25-16-215-017-0000 25-16-215-017-0000 25-16-117-018-0000 25-11-302-009-0000 25-11-302-009-0000 25-11-318-010-0000 25-16-417-015-0000 25-16-417-015-00000 25-16-417-015-00000 25-16-417-015-00000 25-16-417-015-00000 25-16-417-015-00000 25-16-417-015-00000 25-16-417-015-00000 25-16-417-015-00000 25-16-417-015-00000 25-16-417-015-00000 25-16-417-015-00000 25-16-417-015-00000 25-16-417-015-00000 25-16-417-000000 25-16-417-0000000 25-16-417-00000000000000000000000000000000000 | 2346 W PALMER ST 2554 W BELMONT AVE 3012 N ALBANY AVE 4815 N SACRAMENTO AVE 915 W 120TH ST 12130 S GREEN ST 11934 S UNION AVE 334 W 104TH PL 147 W 118TH ST 12137 S HALSTED ST 11119 S ASHLAND AVE 321 W 111TH PL 850 W 122ND ST 342 W 110TH PL 12111 S GREEN ST 640 W 120TH ST 11928 S STEWART AVE 12020 S LOWE AVE 12014 S LOWE AVE 12014 S LOWE AVE 12038 S PERRY AVE 311 W 105TH PL 342 W 105TH ST 11340 S STEWART AVE 11405 S NORMAL AVE 1419 W 113TH PL 10757 S GLENROY AVE 227 W 109TH ST 10940 S BISHOP ST 328 W 110TH PL 253 W 110TH PL 253 W 110TH ST 1419 W 110TH ST 348 W 105TH ST 1419 W 110TH ST 348 W 110TH ST 349 W 115TH ST 349 W 115TH ST 349 W 105TH ST 349 W 105TH ST 349 W 115TH ST 349 W 115TH ST 349 W 105TH ST 349 W 115TH ST | Owned by City | POS-1 RS-3 RM-5 PMD 10 PMD 10 RS-3 RS-2 RS-3 RS-3 PMD 10 RT-4 RS-3 RS-3 RS-3 RS-3 RS-3 RS-3 RS-2 RS-2 RS-2 RS-2 RS-2 RS-2 RS-3 RS-3 RS-3 RS-3 RS-3 RS-3 RS-3 RS-3 | 33 AVONDALE 33 AVONDALE 33 ALBANY PARK 34 WEST PULLMAN 34 WEST PULLMAN 34 WEST PULLMAN 34 ROSELAND 34 WEST PULLMAN 34 ROSELAND 36 ROSELAND 37 ROSELAND 38 ROSELAND 39 ROSELAND 39 ROSELAND 30 ROSELAND 31 ROSELAND 31 ROSELAND 32 ROSELAND 33 ROSELAND 34 ROSELAND 34 ROSELAND 35 ROSELAND 36 ROSELAND 37 ROSELAND 38 ROSELAND 39 ROSELAND 30 ROSELAND 30 ROSELAND 31 ROSELAND 31 ROSELAND 32 ROSELAND 33 ROSELAND 34 ROSELAND 34 ROSELAND 35 ROSELAND 36 ROSELAND 36 ROSELAND 37 ROSELAND 38 ROSELAND | Unverified Unverified Unverified Unverified Verified Verified Verified Verified Verified Unverified | 11/30/1982 - 7/10/2002 - 6/2/2010 - 5/24/2013 - |
| 14-31-112-001-0000 13-24-402-002-0000 13-12-316-033-0000 25-29-203-002-0000 25-28-101-033-0000 25-28-101-033-0000 25-38-101-033-0000 25-38-101-033-0000 25-38-101-030-0000 25-38-116-015-0000 25-38-116-015-0000 25-38-102-0000 25-38-102-0000 25-38-102-0000 25-38-102-0000 25-38-102-0000 25-38-102-0000 25-38-102-0000 25-38-102-0000 25-38-102-0000 25-38-102-0000 25-38-102-0000 25-38-102-0000 25-38-102-0000 25-38-102-0000 25-38-102-0000 25-38-102-0000 25-38-102-0000 25-38-102-0000 25-38-102-0000 25-38-38-38-38-38-38-38-38-38-38-38-38-38- | 2346 W PALMER ST 2554 W BELMONT AVE 3012 N ALBANY AVE 4815 N SACRAMENTO AVE 915 W 120TH ST 12130 S GREEN ST 11934 S UNION AVE 334 W 104TH PL 147 W 118TH ST 12137 S HALSTED ST 11119 S ASHLAND AVE 321 W 111TH PL 850 W 122ND ST 342 W 110TH PL 12111 S GREEN ST 640 W 120TH ST 11928 S STEWART AVE 12020 S LOWE AVE 12014 S LOWE AVE 12014 S LOWE AVE 12014 S LOWE AVE 10538 S PERRY AVE 311 W 105TH PL 342 W 109TH ST 11340 S STEWART AVE 1419 W 113TH PL 10757 S GLENROY AVE 327 W 109TH ST 10917 S WENTWORTH AVE 29 W 112TH ST 10840 S BISHOP ST 328 W 110TH ST 1419 W 10TH ST 1419 S PARNELL AVE 11841 S GREEN ST | Owned by City | POS-1 RS-3 RM-5 PMD 10 PMD 10 RS-3 RS-2 RS-3 PMD 10 RS-3 PMD 10 RS-3 PMD 10 RS-3 RS-2 RS-3 RS-3 RS-2 RS-2 RS-2 RS-2 RS-2 RS-3 RS-3 RS-3 RS-3 RS-3 RS-3 RS-3 RS-3 | 33 AVONDALE 33 AVONDALE 33 AVONDALE 34 AVONDALE 34 AVONDALE 34 AVONDALE 34 WEST PULLMAN 34 ROSELAND 36 ROSELAND 37 ROSELAND 38 ROSELAND 39 ROSELAND 31 ROSELAND 31 ROSELAND 31 ROSELAND 32 ROSELAND 34 ROSELAND 36 ROSELAND 37 ROSELAND 38 ROSELAND 39 ROSELAND 30 ROSELAND 31 ROSELAND 31 ROSELAND 32 ROSELAND 33 ROSELAND 34 ROSELAND 34 ROSELAND 34 ROSELAND 36 ROSELAND 36 ROSELAND 37 ROSELAND 38 ROSELAND 38 ROSELAND 39 ROSELAND 30 ROSELAND 30 ROSELAND 31 ROSELAND 31 ROSELAND 32 ROSELAND 34 ROSELAND 35 ROSELAND 36 ROSELAND 36 ROSELAND 37 ROSELAND 38 ROSELAND 38 ROSELAND 38 ROSELAND 39 ROSELAND 30 ROSELAND 30 ROSELAND 30 ROSELAND 31 ROSELAND 32 ROSELAND 34 ROSELAND 35 ROSELAND 36 ROSELAND 37 ROSELAND 38 ROSELAND 38 ROSELAND 39 ROSELAND 30 ROSELAND 30 ROSELAND 30 ROSELAND 31 ROSELAND 31 ROSELAND 32 ROSELAND 34 ROSELAND | Unverified Unverified Unverified Unverified Verified Verified Verified Verified Verified Verified Unverified Partially Verified Partially Verified Perified | 11/30/1982 - 7/10/2002 - 6/2/2010 - 5/24/2013 |
| 14-31-112-001-0000 13-24-402-002-0000 13-12-4102-002-0000 13-12-316-033-0000 25-29-203-002-0000 25-28-101-033-0000 25-28-101-033-0000 25-28-101-033-0000 25-28-116-015-0000 25-28-116-015-0000 25-28-116-015-0000 25-29-209-036-0000 25-28-102-030-0000 25-28-102-030-0000 25-28-102-030-0000 25-28-102-030-0000 25-28-102-030-0000 25-28-110-030-0000 25-28-110-030-0000 25-28-110-030-0000 25-28-110-030-0000 25-28-110-030-0000 25-16-214-041-0000 25-16-214-041-0000 25-16-214-041-0000 25-16-214-041-0000 25-16-214-041-0000 25-16-214-041-0000 25-16-214-041-0000 25-16-214-041-0000 25-16-415-012-0000 25-16-415-012-0000 25-16-415-012-0000 25-16-415-012-0000 25-16-415-012-0000 25-16-415-012-0000 25-16-415-012-0000 25-16-415-012-0000 25-16-415-012-0000 25-16-415-012-0000 25-16-415-012-0000 25-16-415-012-0000 25-16-415-012-0000 25-16-415-012-0000 25-16-415-012-0000 25-16-415-012-0000 25-16-415-012-0000 25-16-415-012-0000 25-16-415-012-0000 25-16-415-012-0000 25-16-415-012-0000 25-16-415-012-0000 25-16-415-012-0000 25-16-415-012-0000 25-16-415-012-0000 25-16-415-012-0000 25-16-415-012-0000 25-16-415-012-0000 25-16-415-012-0000 25-16-415-012-0000 25-16-415-012-0000 25-16-415-012-0000 25-16-415-012-0000 25-16-415-012-0000 25-16-415-012-0000 25-16-415-012-0000 25-16-415-012-0000 25-16-415-012-0000 25-16-415-012-0000 25-16-415-012-0000 25-16-415-012-0000 25-16-415-012-0000 25-16-415-012-0000 25-16-415-012-0000 25-16-415-012-0000 25-16-415-012-0000 25-16-415-012-0000 25-16-415-012-0000 25-16-415-012-0000 25-16-415-012-0000 25-16-415-012-0000 25-16-415-012-0000 25-16-415-012-0000 25-16-415-012-0000 25-16-415-012-0000 25-16-415-012-0000 25-16-415-012-0000 25-16-415-012-0000 25-16-415-012-0000 25-16-415-012-0000 25-16-415-012-0000 25-16-415-012-0000 25-16-415-012-0000 25-16-415-012-0000 25-16-415-012-0000 25-16-415-012-0000 25-16-415-012-0000 | 2346 W PALMER ST 2554 W BELMONT AVE 3012 N ALBANY AVE 4815 N SACRAMENTO AVE 915 W 120TH ST 12130 5 GREEN ST 11934 S UNION AVE 334 W 104TH PL 147 W 118TH ST 12137 S HALSTED ST 11119 S ASHLAND AVE 321 W 111TH PL 850 W 122ND ST 342 W 110TH PL 12111 5 GREEN ST 640 W 120TH ST 11928 S STEWART AVE 12020 S LOWE AVE 12014 S LOWE AVE 12014 S LOWE AVE 12014 S LOWE AVE 10555 S PERRY AVE 311 W 105TH PL 342 W 109TH ST 11340 S STEWART AVE 1419 S STEWART AVE 1419 S S SEWART AVE 1419 S S S S S S S S S S S S S S S S S S S | Owned by City | POS-1 RS-3 RM-5 PMD 10 PMD 10 RS-3 RS-2 RS-3 PMD 10 RS-3 PMD 10 RT-4 RS-3 RS-3 RS-3 RS-2 RS-2 RS-2 RS-2 RS-2 RS-2 RS-2 RS-2 | 33 AVONDALE 33 AVONDALE 33 AVONDALE 34 AVONDALE 34 AVONDALE 34 AVONDALE 34 WEST PULLMAN 34 ROSELAND 36 ROSELAND 37 ROSELAND 38 ROSELAND 39 ROSELAND 30 ROSELAND 31 ROSELAND 31 ROSELAND 32 ROSELAND 33 ROSELAND 34 ROSELAND 35 ROSELAND 36 ROSELAND 37 ROSELAND 38 ROSELAND 39 ROSELAND 30 ROSELAND 31 ROSELAND 32 ROSELAND 34 ROSELAND 35 ROSELAND 36 ROSELAND 37 ROSELAND 38 ROSELAND 39 ROSELAND 30 ROSELAND 31 ROSELAND 31 ROSELAND 32 ROSELAND 33 ROSELAND 34 ROSELAND 34 ROSELAND 35 ROSELAND 36 ROSELAND 37 ROSELAND 38 ROSELAND 39 ROSELAND 30 ROSELAND 31 ROSELAND 31 ROSELAND 32 ROSELAND 33 ROSELAND 34 ROSELAND 34 ROSELAND 34 ROSELAND 35 ROSELAND 36 ROSELAND 37 ROSELAND 38 ROSELAND 39 ROSELAND 30 ROSELAND 30 ROSELAND 31 ROSELAND 32 ROSELAND 33 ROSELAND 34 ROSELAND 35 ROSELAND 36 ROSELAND 36 ROSELAND 37 ROSELAND 38 ROSELAND 39 ROSELAND 30 ROSELAND 30 ROSELAND 31 ROSELAND 32 ROSELAND 34 ROSELAND 34 ROSELAND 35 ROSELAND 36 ROSELAND 36 ROSELAND 37 ROSELAND 38 ROSELAND 38 ROSELAND 39 ROSELAND 30 ROSELAND 30 ROSELAND 30 ROSELAND 31 ROSELAND 31 ROSELAND 32 ROSELAND 34 ROSELAND 35 ROSELAND 36 ROSELAND 37 ROSELAND 38 ROSELAND 38 ROSELAND 39 ROSELAND 30 ROSELAND 30 ROSELAND 30 ROSELAND 31 ROSELAND 31 ROSELAND 32 ROSELAND 34 ROSELAND 34 ROSELAND 36 ROSELAND 37 ROSELAND 38 ROSELAND 38 ROSELAND 39 ROSELAND 30 ROSELAND 30 ROSELAND 31 ROSELAND 31 ROSELAND 32 ROSELAND 34 ROSELAND 34 ROSELAND 36 ROSELAND 37 ROSELAND 38 ROSELAND 38 ROSELAND 39 ROSELAND 30 ROSELAND 30 ROSELAND 31 ROSELAN | Unverified Unverified Unverified Unverified Verified Verified Verified Verified Verified Unverified Partially Verified Verifie | 11/30/1982 - 7/10/2002 - 6/2/2010 - 5/24/2013 |
| 14-31-112-001-0000 13-24-402-002-0000 13-12-316-033-0000 25-29-203-002-0000 25-29-209-047-0000 25-28-101-033-0000 25-16-206-036-0000 25-28-116-015-0000 25-28-116-015-0000 25-28-116-015-0000 25-29-209-036-00000 25-21-204-007-0000 25-29-209-036-00000 25-28-102-038-00000 25-28-102-038-00000 25-28-102-038-00000 25-28-102-038-00000 25-28-110-030-00000 25-28-110-030-00000 25-28-110-030-00000 25-28-110-030-00000 25-16-215-017-00000 25-16-215-017-00000 25-16-215-017-00000 25-16-215-017-00000 25-16-11-017-010000 25-16-11-017-01000000000000000000000000000 | 2346 W PALMER ST 2554 W BELMONT AVE 3012 N ALBANY AVE 4815 N SACRAMENTO AVE 915 W 120TH ST 12130 S GREEN ST 11934 S UNION AVE 334 W 104TH PL 147 W 118TH ST 12137 S HALSTED ST 11119 S ASHLAND AVE 321 W 111TH PL 850 W 122ND ST 342 W 10TH PL 12111 S GREEN ST 640 W 120TH ST 11928 S STEWART AVE 12020 S LOWE AVE 12014 S LOWE AVE 12014 S LOWE AVE 10538 S PERRY AVE 311 W 106TH PL 342 W 109TH ST 11340 S STEWART AVE 11405 S NORMAL AVE 1419 W 113TH PL 10757 S GLENROY AVE 327 W 109TH ST 10940 S BISHOP ST 328 W 110TH PL 253 W 110TH ST 1419 W 113TH PL 253 W 110TH ST 1419 W 113TH PL 1757 S GLENROY AVE 327 W 109TH ST 10940 S BISHOP ST 328 W 110TH PL 253 W 110TH ST 1419 S GREEN ST 1426 W 111TH ST | Owned by City | POS-1 RS-3 RM-5 PMD 10 PMD 10 RS-3 RS-2 RS-3 RS-3 PMD 10 RT-4 RS-3 RS-3 RS-3 RS-3 RS-3 RS-3 RS-3 RS-3 | 33 AVONDALE 33 AVONDALE 33 ALBANY PARK 34 WEST PULLMAN 34 ROSELAND 36 ROSELAND 37 ROSELAND 38 ROSELAND 39 ROSELAND 39 ROSELAND 30 ROSELAND 30 ROSELAND 31 ROSELAND 32 ROSELAND 33 ROSELAND 34 ROSELAND 34 ROSELAND 35 ROSELAND 36 ROSELAND 37 ROSELAND 38 ROSELAND 39 ROSELAND 30 ROSELAND 30 ROSELAND 31 ROSELAND 31 ROSELAND 32 ROSELAND 33 ROSELAND 34 ROSELAND 34 ROSELAND 35 ROSELAND 36 ROSELAND 37 ROSELAND 38 ROSELAND 39 ROSELAND 30 ROSELAND 30 ROSELAND 31 ROSELAND 31 ROSELAND 32 ROSELAND 33 ROSELAND 34 ROSELAND 35 ROSELAND 36 ROSELAND 36 ROSELAND 37 ROSELAND 37 ROSELAND 38 ROSELAND 38 ROSELAND 39 ROSELAND 30 ROSELAND 30 ROSELAND 30 ROSELAND 31 ROSELAND 31 ROSELAND 32 ROSELAND 34 ROSELAND 34 ROSELAND 35 ROSELAND 36 ROSELAND 36 ROSELAND 37 ROSELAND 37 ROSELAND 38 ROSELAND | Unverified - Unverified - Unverified - Unverified - Unverified - Verified - Partially Verified - Verified - Verified - Verified - Verified - Unverified - Unverif | 11/30/1982 - 7/10/2002 - 6/2/2010 - 5/24/2013 |
| 14-31-112-001-0000 13-24-402-002-0000 13-12-316-033-0000 25-29-203-002-0000 25-28-101-033-0000 25-28-101-033-0000 25-28-101-033-0000 25-28-101-033-0000 25-28-116-015-0000 25-28-116-015-0000 25-28-116-015-0000 25-28-102-0000 25-28-102-0000 25-28-102-00000 25-28-102-0000 25-28-102-0000 25-28-102-0000 25-28-102-0000 25-28-102-0000 25-28-102-0000 25-28-102-0000 25-28-102-0000 25-28-102-0000 25-28-102-0000 25-16-215-017-0000 25-16-215-017-0000 25-16-215-017-0000 25-16-215-017-0000 25-11-302-00000 25-20-112-00000 25-11-302-000000 25-11-302-0000000 25-11-302-00000000000000000000000000000000 | 2346 W PALMER ST 2554 W BELMONT AVE 3012 N ALBANY AVE 4815 N SACRAMENTO AVE 915 W 120TH ST 12130 S GREEN ST 11934 S UNION AVE 334 W 104TH PL 147 W 118TH ST 12137 S HALSTED ST 11119 S ASHLAND AVE 321 W 111TH PL 850 W 122ND ST 342 W 110TH PL 12111 S GREEN ST 640 W 120TH ST 11928 S STEWART AVE 12020 S LOWE AVE 12014 S LOWE AVE 12014 S LOWE AVE 12014 S LOWE AVE 10538 S PERRY AVE 311 W 105TH PL 342 W 109TH ST 11340 S STEWART AVE 149 W 113TH PL 10757 S GLENROY AVE 327 W 109TH ST 10917 S WENTWORTH AVE 29 W 112TH ST 10917 S WENTWORTH AVE 29 W 112TH ST 1040 S BISHOP ST 328 W 110TH PL 253 W 110TH ST 1419 W 110TH ST 348 W 105TH ST 149 W 110TH ST 1419 S PARNELL AVE 11841 S GREEN ST 226 W 111TH ST 12138 S UNION AVE | Owned by City - | POS-1 RS-3 RM-5 PMD 10 PMD 10 RS-3 RS-2 RS-3 PMD 10 RS-3 PMD 10 RS-3 PMD 10 RS-3 RS-3 RS-3 RS-3 RS-3 RS-2 RS-2 RS-2 RS-2 RS-2 RS-2 RS-2 RS-2 | 33 AVONDALE 33 AVONDALE 33 AVONDALE 34 AVONDALE 34 AVONDALE 34 AVONDALE 34 WEST PULLMAN 34 ROSELAND 36 ROSELAND 36 ROSELAND 37 ROSELAND 38 ROSELAND 39 ROSELAND 30 ROSELAND 30 ROSELAND 31 ROSELAND 32 ROSELAND 34 ROSELAND 34 ROSELAND 35 ROSELAND 36 ROSELAND 36 ROSELAND 37 ROSELAND 38 ROSELAND 39 ROSELAND 30 ROSELAND 31 ROSELAND 31 ROSELAND 32 ROSELAND 33 ROSELAND 34 ROSELAND 34 ROSELAND 35 ROSELAND 36 ROSELAND 36 ROSELAND 37 ROSELAND 38 ROSELAND 39 ROSELAND 30 ROSELAND 30 ROSELAND 31 ROSELAND 31 ROSELAND 32 ROSELAND 34 ROSELAND 34 ROSELAND 35 ROSELAND 36 ROSELAND 37 ROSELAND 38 ROSELAND 38 ROSELAND 39 ROSELAND 30 ROSELAND 30 ROSELAND 30 ROSELAND 31 ROSELAND 31 ROSELAND 32 ROSELAND 34 ROSELAND 34 ROSELAND 34 ROSELAND 34 ROSELAND 34 ROSELAND | Unverified Unverified Unverified Unverified Verified Verified Verified Verified Unverified Verified Verifi | 11/30/1982 - 7/10/2002 - 6/2/2010 - 5/24/2013 |
| 14-31-112-001-0000 13-24-402-002-0000 13-12-4102-002-0000 13-12-316-033-0000 25-29-203-002-0000 25-28-101-033-0000 25-28-101-033-0000 25-28-101-033-0000 25-28-116-015-0000 25-28-116-015-0000 25-28-116-015-0000 25-29-209-036-0000 25-28-102-030-0000 25-28-102-030-0000 25-28-102-030-0000 25-28-102-030-0000 25-28-102-030-0000 25-28-102-030-0000 25-28-110-030-0000 25-28-110-030-0000 25-28-110-030-0000 25-16-214-041-0000 25-16-214-041-0000 25-16-214-041-0000 25-16-214-041-0000 25-16-214-041-0000 25-16-214-015-0000 25-11-3002-00000 25-12-11-011-00000 25-12-121-011-00000 25-16-415-012-00000 25-16-415-012-00000 25-16-415-012-00000 25-16-415-012-00000 25-16-415-012-00000 25-16-415-012-00000 25-16-415-012-00000 25-16-415-012-00000 25-16-415-012-00000 25-16-415-012-00000 25-16-415-012-00000 25-16-415-012-00000 25-16-415-012-00000 25-16-415-012-00000 25-16-415-012-00000 25-16-415-012-00000 25-16-415-012-00000 25-16-415-012-00000 25-16-415-012-00000 25-16-415-012-00000 25-16-415-012-00000 25-16-415-012-00000 25-16-415-012-00000 25-16-415-012-000000 25-16-415-012-000000 25-16-415-012-000000 25-16-415-012-000000000000000000000000000000000 | 2346 W PALMER ST 2554 W BELMONT AVE 3012 N ALBANY AVE 4815 N SACRAMENTO AVE 915 W 120TH ST 12130 5 GREEN ST 11934 S UNION AVE 334 W 104TH PL 147 W 118TH ST 12137 S HALSTED ST 11119 S ASHLAND AVE 321 W 111TH PL 850 W 122ND ST 342 W 110TH PL 12111 5 GREEN ST 640 W 120TH ST 11928 S STEWART AVE 12020 S LOWE AVE 12014 S LOWE AVE 12014 S LOWE AVE 12014 S LOWE AVE 1311 W 106TH PL 342 W 109TH ST 11340 S STEWART AVE 1419 S STEWART AVE 1 | Owned by City | POS-1 RS-3 RM-5 PMD 10 PMD 10 RS-3 RS-2 RS-3 PMD 10 RT-4 RS-3 PMD 10 RT-4 RS-3 RS-3 RS-3 RS-3 RS-2 RS-2 RS-2 RS-2 RS-2 RS-2 RS-2 RS-2 | 33 AVONDALE 33 AVONDALE 33 AVONDALE 34 AVONDALE 34 AVONDALE 35 ALBANY PARK 34 WEST PULLMAN 34 ROSELAND 36 ROSELAND 37 ROSELAND 38 ROSELAND 39 ROSELAND 30 ROSELAND 31 ROSELAND 32 ROSELAND 34 ROSELAND 35 ROSELAND 36 ROSELAND 37 ROSELAND 38 ROSELAND 39 ROSELAND 30 ROSELAND 31 ROSELAND 32 ROSELAND 34 ROSELAND 35 ROSELAND 36 ROSELAND 37 ROSELAND 38 ROSELAND 39 ROSELAND 30 ROSELAND 31 ROSELAND 32 ROSELAND 33 ROSELAND 34 ROSELAND 35 ROSELAND 36 ROSELAND 37 ROSELAND 38 ROSELAND 39 ROSELAND 30 ROSELAND 31 ROSELAND 31 ROSELAND 32 ROSELAND 33 ROSELAND 34 ROSELAND 34 ROSELAND 35 ROSELAND 36 ROSELAND 37 ROSELAND 38 ROSELAND 39 ROSELAND 30 ROSELAND 31 ROSELAND 31 ROSELAND 32 ROSELAND 33 ROSELAND 34 ROSELAND 34 ROSELAND 35 ROSELAND 36 ROSELAND 37 ROSELAND 38 ROSELAND 39 ROSELAND 30 ROSELAND 30 ROSELAND 31 ROSELAND 32 ROSELAND 33 ROSELAND 34 ROSELAND 35 ROSELAND 36 ROSELAND 37 ROSELAND 38 ROSELAND 39 ROSELAND 30 ROSELAND 30 ROSELAND 31 ROSELAND 32 ROSELAND 33 ROSELAND 34 ROSELAND 35 ROSELAND 36 ROSELAND 37 ROSELAND 38 ROSELAND 39 ROSELAND 30 ROSELAND 30 ROSELAND 30 ROSELAND 31 ROSELAND 32 ROSELAND 33 ROSELAND 34 ROSELAND 35 ROSELAND 36 ROSELAND 37 ROSELAND 38 ROSELAND 39 ROSELAND 30 ROSELAND 30 ROSELAND 30 ROSELAND 31 ROSELAND 32 ROSELAND 33 ROSELAND 34 ROSELAND 34 ROSELAND 35 ROSELAND 36 ROSELAND 36 ROSELAND 37 ROSELAND 38 ROSELAND 38 ROSELAND 39 ROSELAND 30 ROSELAND 30 ROSELAND 30 ROSELAND 31 ROSELAND 32 ROSELAND 34 ROSELAND 36 ROSELAND 37 ROSELAND 38 ROSELAND 38 ROSELAND 39 ROSELAND 30 ROSELAND 30 ROSELAND 30 ROSELAND 31 ROSELAND 31 ROSELAND 32 ROSELAND 34 ROSELAND 36 ROSELAND 37 ROSELAND 38 ROSELAND 38 ROSELAND 39 ROSELAND 30 ROSELAND | Unverified Unverified Unverified Verified Verified Verified Verified Verified Verified Unverified Verified Verified Verified Verified Verified Verified Unverified Unverified Unverified Unverified Verified Verified Verified Unverified Unverified Unverified Unverified Verified Verified Unverified Unverified Unverified Unverified Unverified Unverified Unverified Unverified Verified Verified Unverified Unver | 11/30/1982 - 7/10/2002 - 6/2/2010 - 5/24/2013 |
| 14-31-112-001-0000 13-24-402-002-0000 13-12-316-033-0000 25-29-203-002-0000 25-29-209-047-0000 25-28-101-033-0000 25-16-206-036-0000 25-28-116-015-0000 25-28-116-015-0000 25-28-116-015-0000 25-29-209-036-0000 25-29-209-036-0000 25-28-102-038-0000 25-28-102-038-0000 25-28-102-038-0000 25-28-102-038-0000 25-28-110-043-0000 25-28-110-043-0000 25-28-110-043-0000 25-16-215-017-0000 25-16-215-017-0000 25-16-215-017-0000 25-16-215-017-0000 25-16-117-018-0000 25-16-117-018-0000 25-16-117-018-0000 25-16-118-018-0000 25-16-118-018-0000 25-16-118-018-0000 25-16-118-018-0000 25-16-118-018-00000 25-16-118-018-00000 25-16-118-018-00000 25-16-118-018-000000 25-16-118-018-0000000000000000000000000000 | 2346 W PALMER ST 2554 W BELMONT AVE 3012 N ALBANY AVE 4815 N SACRAMENTO AVE 915 W 120TH ST 12130 S GREEN ST 11934 S UNION AVE 334 W 104TH PL 147 W 118TH ST 12137 S HALSTED ST 11119 S ASHLAND AVE 321 W 111TH PL 850 W 122ND ST 342 W 10TH PL 12111 S GREEN ST 640 W 120TH ST 11928 S STEWART AVE 12020 S LOWE AVE 12014 S LOWE AVE 12014 S LOWE AVE 10538 S PERRY AVE 311 W 106TH PL 342 W 109TH ST 11340 S STEWART AVE 11405 S NORMAL AVE 1419 W 113TH PL 10757 S GLENROY AVE 327 W 109TH ST 10940 S BISHOP ST 328 W 110TH PL 253 W 110TH ST 1419 W 113TH PL 253 W 110TH ST 1419 W 113TH PL 1575 S GLENROY AVE 327 W 109TH ST 10940 S BISHOP ST 328 W 110TH PL 253 W 110TH ST 1419 W 113TH ST 10940 S BISHOP ST 328 W 110TH PL 253 W 110TH ST 1419 W 110TH ST | Owned by City | POS-1 RS-3 RM-5 PMD 10 PMD 10 RS-3 RS-2 RS-3 RS-3 PMD 10 RT-4 RS-3 RS-3 RS-3 RS-3 RS-3 RS-3 RS-3 RS-3 | 33 AVONDALE 33 AVONDALE 33 ALBANY PARK 34 WEST PULLMAN 34 WEST PULLMAN 34 WEST PULLMAN 34 ROSELAND 34 WEST PULLMAN 34 ROSELAND 35 WEST PULLMAN 36 ROSELAND 37 WEST PULLMAN 37 ROSELAND 38 WEST PULLMAN 39 WEST PULLMAN 30 WEST PULLMAN 30 WEST PULLMAN 31 WEST PULLMAN 32 WEST PULLMAN 33 WEST PULLMAN 34 WEST PULLMAN 34 ROSELAND 36 ROSELAND 37 ROSELAND 38 ROSELAND 39 ROSELAND 30 ROSELAND 31 ROSELAND 31 ROSELAND 32 ROSELAND 33 ROSELAND 34 ROSELAND 35 ROSELAND 36 ROSELAND 37 ROSELAND 38 ROSELAND 39 ROSELAND 30 ROSELAND 31 ROSELAND 31 ROSELAND 32 ROSELAND 33 ROSELAND 34 ROSELAND 35 ROSELAND 36 ROSELAND 37 ROSELAND 38 ROSELAND 39 ROSELAND 30 ROSELAND 30 ROSELAND 31 ROSELAND 32 ROSELAND 33 ROSELAND 34 ROSELAND 35 ROSELAND 36 ROSELAND 37 ROSELAND 38 ROSELAND 39 ROSELAND 30 ROSELAND 30 ROSELAND 31 ROSELAND 31 ROSELAND 32 ROSELAND 33 ROSELAND 34 ROSELAND 35 ROSELAND 36 ROSELAND 37 ROSELAND 38 ROSELAND 39 ROSELAND 30 ROSELAND 30 ROSELAND 31 ROSELAND 32 ROSELAND 33 ROSELAND 34 ROSELAND 35 ROSELAND 36 ROSELAND 37 ROSELAND 38 ROSELAND 39 ROSELAND 30 ROSELAND 30 ROSELAND 31 ROSELAND 32 ROSELAND 33 ROSELAND 34 ROSELAND 35 ROSELAND 36 ROSELAND 37 ROSELAND 38 ROSELAND 39 ROSELAND 30 ROSELAND 30 ROSELAND 30 ROSELAND 31 ROSELAND 31 ROSELAND 32 ROSELAND 33 ROSELAND 34 ROSELAND 35 ROSELAND 36 ROSELAND 37 ROSELAND 38 ROSELAND 38 ROSELAND 39 ROSELAND 30 ROSELAND 30 ROSELAND 30 ROSELAND 31 ROSELAND 31 ROSELAND 32 ROSELAND 34 ROSELAND 35 ROSELAND 36 ROSELAND 37 ROSELAND 38 ROSELAND 39 ROSELAND 30 ROSELAND 30 ROSELAND 30 ROSELAND 31 ROSELAND 32 ROSELAND 33 ROSELAND 34 ROSELAND 34 ROSELAND 35 ROSELAND 36 ROSELAND 37 ROSELAND 38 ROSELAND 38 ROSELAND 39 ROSELAND 30 ROSELAND 30 ROSELAND 30 ROSELAND 31 ROSELAND 31 ROSELAND 31 ROSELAND 32 ROSELAND 34 ROSELAND 36 ROSELAND 37 ROSELAND 37 ROSELAND 38 ROSELAND 38 ROSELAND 39 ROSELAND 30 ROSE | Unverified - Unverified - Unverified - Unverified - Unverified - Verified - Partially Verified - Verified - Verified - Verified - Verified - Unverified - Unverif | 11/30/1982 - 7/10/2002 - 6/2/2010 - 5/24/2013 |
| 14-31-112-001-0000 13-24-402-002-0000 13-12-316-033-0000 25-29-203-002-0000 25-28-101-033-0000 25-28-101-033-0000 25-28-101-033-0000 25-28-101-033-0000 25-28-101-033-0000 25-28-101-030-0000 25-28-116-015-0000 25-28-116-015-0000 25-28-116-015-0000 25-28-101-030-0000 25-28-101-030-0000 25-28-101-030-0000 25-28-101-030-0000 25-28-101-030-0000 25-28-101-030-0000 25-28-101-030-0000 25-28-101-030-0000 25-28-101-030-0000 25-28-101-030-0000 25-28-101-030-0000 25-28-101-030-0000 25-28-11-030-0000 25-28-11-030-00000 25-28-11-030-00000 25-28-11-030-00000 25-28-11-030-00000 25-28-11-030-00000 25-28-11-030-00000 25-28-11-030-00000 25-28-11-030-0000000000000000000000000000000 | 2346 W PALMER ST 2554 W BELMONT AVE 3012 N ALBANY AVE 4815 N SACRAMENTO AVE 915 W 120TH ST 12130 S GREEN ST 11934 S UNION AVE 334 W 104TH PL 147 W 118TH ST 12137 S HALSTED ST 11119 S ASHLAND AVE 321 W 111TH PL 850 W 122ND ST 342 W 110TH PL 12111 S GREEN ST 640 W 120TH ST 11928 S STEWART AVE 12020 S LOWE AVE 12014 S LOWE AVE 12014 S LOWE AVE 12014 S LOWE AVE 10538 S PERRY AVE 311 W 105TH PL 342 W 109TH ST 11340 S STEWART AVE 149 W 113TH PL 10757 S GLENROY AVE 327 W 109TH ST 10917 S WENTWORTH AVE 29 W 112TH ST 10917 S WENTWORTH AVE 29 W 112TH ST 1040 S BISHOP ST 328 W 110TH PL 253 W 110TH ST 1419 W 110TH ST 348 W 105TH ST 1419 W 110TH ST 1419 S SINION AVE 638 W 120TH ST 12138 S UNION AVE 638 W 120TH ST 12138 S UNION AVE | Owned by City - | POS-1 RS-3 RM-5 PMD 10 PMD 10 RS-3 RS-2 RS-3 RS-3 PMD 10 RS-3 PMD 10 RS-3 RS-3 RS-3 RS-3 RS-3 RS-2 RS-2 RS-2 RS-2 RS-2 RS-2 RS-2 RS-2 | 33 AVONDALE 33 AVONDALE 33 AVONDALE 33 ALBANY PARK 34 WEST PULLMAN 36 WEST PULLMAN 37 WEST PULLMAN 38 WEST PULLMAN 39 WEST PULLMAN 30 WEST PULLMAN 30 WEST PULLMAN 31 WEST PULLMAN 32 WEST PULLMAN 33 WEST PULLMAN 34 WEST PULLMAN 34 ROSELAND 34 ROSELAND 34 ROSELAND 35 ROSELAND 36 MORGAN PARK 37 MORGAN PARK 38 MORGAN PARK 39 MORGAN PARK 30 ROSELAND 31 ROSELAND 32 MORGAN PARK 34 ROSELAND 34 ROSELAND 35 ROSELAND 36 ROSELAND 37 ROSELAND 38 ROSELAND 39 ROSELAND 30 ROSELAND 31 ROSELAND 31 ROSELAND 32 ROSELAND 34 ROSELAND 34 ROSELAND 35 ROSELAND 36 ROSELAND 37 ROSELAND 38 ROSELAND 39 ROSELAND 30 ROSELAND 31 ROSELAND 31 ROSELAND 32 ROSELAND 33 ROSELAND 34 ROSELAND 34 ROSELAND 35 ROSELAND 36 ROSELAND 37 ROSELAND 38 ROSELAND 39 ROSELAND 30 ROSELAND 31 ROSELAND 31 ROSELAND 32 ROSELAND 33 ROSELAND 34 ROSELAND 35 ROSELAND 36 ROSELAND 37 ROSELAND 38 ROSELAND 39 ROSELAND 39 ROSELAND 30 ROSELAND 31 ROSELAND 31 ROSELAND 32 ROSELAND 33 ROSELAND 34 ROSELAND 35 ROSELAND 36 ROSELAND 37 ROSELAND 38 ROSELAND 39 ROSELAND 30 ROSELAND 30 ROSELAND 31 ROSELAND 32 ROSELAND 33 ROSELAND 34 ROSELAND 35 ROSELAND 36 ROSELAND 37 ROSELAND 38 ROSELAND 39 ROSELAND 30 ROSELAND 30 ROSELAND 31 ROSELAND 32 ROSELAND 33 ROSELAND 34 ROSELAND 35 ROSELAND 36 ROSELAND 37 ROSELAND 38 ROSELAND 39 ROSELAND 30 ROSELAND 30 ROSELAND 31 ROSELAND 32 ROSELAND 34 ROSELAND 34 ROSELAND 35 ROSELAND 36 ROSELAND 37 ROSELAND 38 ROSELAND 39 ROSELAND 30 ROSELAND 30 ROSELAND 30 ROSELAND 31 ROSELAND 32 ROSELAND 34 ROSELAND 34 ROSELAND 34 ROSELAND 35 ROSELAND 36 ROSELAND 37 ROSELAND 38 ROSELAND 39 ROSELAND 30 ROSELAND 30 ROSELAND 30 ROSELAND 31 ROSELAND 34 ROSELAND 34 ROSELAND 34 ROSELAND 36 ROSELAND 37 ROSELAND 38 ROSELAND 38 ROSELAND 39 ROSELAND 30 ROSELAND 30 ROSELAND 30 ROSELAND 31 ROSELAND 34 ROSELAND 34 ROSELAND 34 ROSELAND 36 ROSELAND 37 ROSELAND 38 ROSELAND 38 ROSELAND 39 ROSELAND 30 R | Unverified Unverified Unverified Verified Verified Verified Verified Verified Verified Verified Unverified Unv | 11/30/1982 - 7/10/2002 - 6/2/2010 - 5/24/2013 |
| 14-31-112-001-0000 13-24-402-002-0000 13-12-316-033-0000 25-29-203-002-0000 25-28-101-033-0000 25-28-101-033-0000 25-28-101-035-0000 25-28-101-035-0000 25-28-101-035-0000 25-28-101-035-0000 25-28-101-035-0000 25-28-101-035-0000 25-28-101-035-0000 25-28-101-035-0000 25-28-101-035-0000 25-28-101-035-0000 25-28-101-035-0000 25-28-101-035-0000 25-28-101-035-0000 25-28-101-035-0000 25-101-035-0000 25-101-035-0000 25-101-035-0000 25-101-035-0000 25-101-035-0000 25-101-035-0000 25-101-035-0000 25-101-035-0000 25-101-035-0000 25-101-035-0000 25-101-035-0000 25-101-035-0000 25-101-035-0000 25-101-035-0000 25-101-035-0000 25-101-035-0000 25-101-035-0000 25-101-035-0000 25-101-035-0000 25-101-035-0000 25-101-035-0000 25-101-035-00000 25-101-035-00000 25-101-035-000000 25-101-035-00000 25-101-035-000000 25-101-035-000000000000000000000000000000 | 2346 W PALMER ST 2554 W BELMONT AVE 3012 N ALBANY AVE 4815 N SACRAMENTO AVE 915 W 120TH ST 12130 S GREEN ST 11934 S UNION AVE 334 W 104TH PL 147 W 118TH ST 12137 S HALSTED ST 11119 S ASHLAND AVE 321 W 111TH PL 850 W 122ND ST 342 W 110TH PL 12111 S GREEN ST 640 W 120TH ST 11928 S STEWART AVE 12020 S LOWE AVE 12014 S LOWE AVE 12014 S LOWE AVE 12014 S LOWE AVE 12014 S LOWE AVE 11313 W 106TH PL 312 W 109TH ST 11340 S STEWART AVE 1419 W 113TH PL 10757 S GLENROY AVE 327 W 109TH ST 10917 S WENTWORTH AVE 29 W 112TH ST 10940 S BISHOP ST 328 W 110TH PL 253 W 110TH PL 253 W 110TH ST 330 W 105TH ST 1419 W 110TH ST 330 W 105TH ST 11950 S PARNELL AVE 11841 S GREEN ST 226 W 111TH ST 355 W 119TH ST 12138 S UNION AVE 638 W 120TH ST | Owned by City | POS-1 RS-3 RM-5 PMD 10 PMD 10 RS-3 RS-2 RS-3 PMD 10 RT-4 RS-3 PMD 10 RT-4 RS-3 RS-3 RS-3 RS-3 RS-2 RS-2 RS-2 RS-2 RS-2 RS-2 RS-2 RS-2 | 33 AVONDALE 33 AVONDALE 33 AVONDALE 34 AVONDALE 34 AVONDALE 35 ALBANY PARK 34 WEST PULLMAN 36 WEST PULLMAN 37 WEST PULLMAN 38 WEST PULLMAN 39 WEST PULLMAN 30 WEST PULLMAN 30 WEST PULLMAN 31 WEST PULLMAN 32 WEST PULLMAN 34 ROSELAND 34 ROSELAND 35 ROSELAND 36 ROSELAND 37 ROSELAND 38 MORGAN PARK 39 ROSELAND 30 MORGAN PARK 30 MORGAN PARK 31 ROSELAND 32 MORGAN PARK 33 ROSELAND 34 MORGAN PARK 36 ROSELAND 37 MORGAN PARK 37 ROSELAND 38 MORGAN PARK 39 ROSELAND 30 MORGAN PARK 30 ROSELAND 31 MORGAN PARK 31 ROSELAND 32 MORGAN PARK 33 ROSELAND 34 MORGAN PARK 36 ROSELAND 37 MORGAN PARK 38 ROSELAND 39 MORGAN PARK 39 ROSELAND 30 MORGAN PARK 31 ROSELAND 31 MORGAN PARK 32 ROSELAND 33 MORGAN PARK 34 ROSELAND 34 WEST PULLMAN | Unverified Unverified Unverified Verified Verified Verified Verified Unverified Unverified Verified Verified Unverified U | 11/30/1982 - 7/10/2002 - 6/2/2010 - 5/24/2013 |
| 14-31-112-001-0000 13-24-402-002-0000 13-12-316-033-0000 25-29-209-047-0000 25-28-101-033-0000 25-28-209-047-0000 25-28-101-033-0000 25-16-206-036-0000 25-28-116-015-0000 25-28-116-015-0000 25-29-209-036-0000 25-29-209-036-0000 25-28-102-038-0000 25-28-102-038-0000 25-28-102-038-0000 25-28-102-038-0000 25-28-102-038-0000 25-28-110-030-0000 25-28-110-030-0000 25-28-110-030-0000 25-28-110-030-0000 25-28-110-030-0000 25-16-215-017-0000 25-16-215-017-0000 25-16-215-017-0000 25-16-215-017-0000 25-16-215-019-0000 25-16-215-019-0000 25-16-415-012-0000 25-16-415-012-0000 25-16-415-012-0000 25-16-415-012-0000 25-16-415-012-0000 25-16-415-012-0000 25-16-415-012-0000 25-16-415-012-0000 25-16-415-012-0000 25-16-415-012-0000 25-16-428-031-0000 25-16-26-099-0000 25-16-28-104-039-0000 25-28-110-410-0000 25-28-110-410-0000 25-28-110-410-0000 25-28-110-410-0000 25-28-110-410-0000 25-28-110-410-0000 25-28-110-410-0000 25-28-110-410-0000 25-28-110-410-0000 25-28-110-410-0000 25-28-110-410-0000 25-28-110-410-0000 25-28-110-410-0000 25-28-110-410-0000 25-28-110-410-0000 25-28-110-410-0000 25-28-110-410-0000 25-28-110-410-0000 25-28-110-410-0000 25-28-110-410-0000 25-28-110-410-0000 25-28-110-410-0000 25-28-110-410-0000 25-28-110-410-0000 25-28-110-410-0000 25-28-110-410-0000 25-28-110-410-0000 25-28-110-410-0000 25-28-110-410-0000 25-28-110-410-0000 25-28-110-410-0000 25-28-110-410-0000 25-28-110-410-0000 25-28-110-410-0000 25-28-110-410-0000 25-28-110-410-0000 25-28-110-410-0000 25-28-110-410-0000 25-28-110-410-0000 25-28-110-410-0000 25-28-110-410-0000 25-28-110-410-0000 25-28-110-410-0000 25-28-110-410-0000 25-28-110-410-0000 25-28-110-410-0000 25-28-110-410-0000 25-28-110-410-0000 25-28-110-410-0000 25-28-110-410-0000 25-28-110-410-0000 25-28-110-410-0000 | 2346 W PALMER ST 2554 W BELMONT AVE 3012 N ALBANY AVE 4815 N SACRAMENTO AVE 915 W 120TH ST 12130 S GREEN ST 11934 S UNION AVE 334 W 104TH PL 147 W 118TH ST 12137 S HALSTED ST 11119 S ASHLAND AVE 321 W 111TH PL 850 W 122ND ST 342 W 107TH PL 12111 S GREEN ST 640 W 120TH ST 11928 S STEWART AVE 12020 S LOWE AVE 12014 S LOWE AVE 12014 S LOWE AVE 12015 S STEWART AVE 1419 W 105TH PL 144 W 109TH ST 11340 S STEWART AVE 1419 W 113TH PL 10757 S GLENROY AVE 327 W 109TH ST 10917 S WENTWORTH AVE 29 W 112TH ST 10940 S BISHOP ST 328 W 110TH PL 253 W 110TH ST 1419 W 113TH ST 1340 S GREEN ST 264 W 111TH ST 1350 W 105TH ST 1419 W 113TH ST 10940 S BISHOP ST 328 W 110TH ST 1419 W 110TH ST | Owned by City - | POS-1 RS-3 RM-5 PMD 10 PMD 10 RS-3 RS-2 RS-3 PMD 10 RT-4 RS-3 PMD 10 RT-4 RS-3 RS-3 RS-3 RS-3 RS-3 RS-3 RS-3 RS-3 | 33 AVONDALE 33 AVONDALE 33 AVONDALE 34 AVONDALE 34 AVONDALE 34 AVONDALE 34 WEST PULLMAN 36 WEST PULLMAN 37 WEST PULLMAN 38 WEST PULLMAN 39 WEST PULLMAN 30 WEST PULLMAN 30 WEST PULLMAN 31 WEST PULLMAN 32 WEST PULLMAN 34 ROSELAND 34 ROSELAND 34 ROSELAND 34 ROSELAND 34 ROSELAND 34 ROSELAND 34 MORGAN PARK 35 MORGAN PARK 36 MORGAN PARK 37 MORGAN PARK 38 MORGAN PARK 39 MORGAN PARK 30 ROSELAND 31 ROSELAND 32 ROSELAND 34 ROSELAND 34 ROSELAND 35 ROSELAND 36 ROSELAND 37 ROSELAND 38 ROSELAND 39 MORGAN PARK 39 ROSELAND 30 MORGAN PARK 30 ROSELAND 31 MORGAN PARK 31 ROSELAND 32 MORGAN PARK 33 ROSELAND 34 MORGAN PARK 36 ROSELAND 37 ROSELAND 38 MORGAN PARK 39 ROSELAND 30 MORGAN PARK 31 ROSELAND 31 MORGAN PARK 32 ROSELAND 33 MORGAN PARK 34 ROSELAND 34 WEST PULLMAN | Unverified Unverified Unverified Verified Verified Verified Verified Verified Verified Verified Verified Unverified Unver | 11/30/1982 - 7/10/2002 - 6/2/2010 - 5/24/2013 |
| 14-31-112-001-0000 13-24-402-002-0000 13-12-316-033-0000 25-29-203-002-0000 25-28-101-033-0000 25-28-101-033-0000 25-28-101-035-0000 25-28-101-035-0000 25-28-101-035-0000 25-28-101-035-0000 25-28-101-035-0000 25-28-101-035-0000 25-28-101-035-0000 25-28-101-035-0000 25-28-101-035-0000 25-28-101-035-0000 25-28-101-035-0000 25-28-101-035-0000 25-28-101-035-0000 25-28-101-035-0000 25-101-035-0000 25-101-035-0000 25-101-035-0000 25-101-035-0000 25-101-035-0000 25-101-035-0000 25-101-035-0000 25-101-035-0000 25-101-035-0000 25-101-035-0000 25-101-035-0000 25-101-035-0000 25-101-035-0000 25-101-035-0000 25-101-035-0000 25-101-035-0000 25-101-035-0000 25-101-035-0000 25-101-035-0000 25-101-035-0000 25-101-035-0000 25-101-035-00000 25-101-035-00000 25-101-035-000000 25-101-035-00000 25-101-035-000000 25-101-035-000000000000000000000000000000 | 2346 W PALMER ST 2554 W BELMONT AVE 3012 N ALBANY AVE 4815 N SACRAMENTO AVE 915 W 120TH ST 12130 S GREEN ST 11934 S UNION AVE 334 W 104TH PL 147 W 118TH ST 12137 S HALSTED ST 11119 S ASHLAND AVE 321 W 111TH PL 850 W 122ND ST 342 W 110TH PL 12111 S GREEN ST 640 W 120TH ST 11928 S STEWART AVE 12020 S LOWE AVE 12014 S LOWE AVE 12014 S LOWE AVE 12014 S LOWE AVE 12014 S LOWE AVE 11313 W 106TH PL 312 W 109TH ST 11340 S STEWART AVE 1419 W 113TH PL 10757 S GLENROY AVE 327 W 109TH ST 10917 S WENTWORTH AVE 29 W 112TH ST 10940 S BISHOP ST 328 W 110TH PL 253 W 110TH PL 253 W 110TH ST 330 W 105TH ST 1419 W 110TH ST 330 W 105TH ST 11950 S PARNELL AVE 11841 S GREEN ST 226 W 111TH ST 355 W 119TH ST 12138 S UNION AVE 638 W 120TH ST | Owned by City | POS-1 RS-3 RM-5 PMD 10 PMD 10 RS-3 RS-2 RS-3 PMD 10 RT-4 RS-3 PMD 10 RT-4 RS-3 RS-3 RS-3 RS-3 RS-2 RS-2 RS-2 RS-2 RS-2 RS-2 RS-2 RS-2 | 33 AVONDALE 33 AVONDALE 33 AVONDALE 34 AVONDALE 34 AVONDALE 35 ALBANY PARK 34 WEST PULLMAN 36 WEST PULLMAN 37 WEST PULLMAN 38 WEST PULLMAN 39 WEST PULLMAN 30 WEST PULLMAN 30 WEST PULLMAN 31 WEST PULLMAN 32 WEST PULLMAN 34 ROSELAND 34 ROSELAND 35 ROSELAND 36 ROSELAND 37 ROSELAND 38 MORGAN PARK 39 ROSELAND 30 MORGAN PARK 30 MORGAN PARK 31 ROSELAND 32 MORGAN PARK 33 ROSELAND 34 MORGAN PARK 36 ROSELAND 37 MORGAN PARK 37 ROSELAND 38 MORGAN PARK 39 ROSELAND 30 MORGAN PARK 30 ROSELAND 31 MORGAN PARK 31 ROSELAND 32 MORGAN PARK 33 ROSELAND 34 MORGAN PARK 36 ROSELAND 37 MORGAN PARK 38 ROSELAND 39 MORGAN PARK 39 ROSELAND 30 MORGAN PARK 31 ROSELAND 31 MORGAN PARK 32 ROSELAND 33 MORGAN PARK 34 ROSELAND 34 WEST PULLMAN | Unverified Unverified Unverified Verified Verified Verified Verified Unverified Unverified Verified Verified Unverified U | 11/30/1982 - 7/10/2002 - 6/2/2010 - 5/24/2013 |

| 25-29-210-032-0000 25-28-125-021-0000 | | | | | | |
|----------------------------------------------------------------------------------------------------------------------------------------------------------------------------------------------------------------------------------------------------------------------------------------------------------------------------------------------------------------------------------------------------------------------------------------------------------------------------------------------------------------------------------------------------------------------------------------------------------------------------------------------------------------------------------------------------------------------------------------------------------------------------------------------------------------------------------------------------------------------------------------------------------------------------------------------------------------------------------------------------------------------------------------------------------------------------------------------------------------------------------------------------------------------------------------------------------------------------------------------------------------------------------------------------------------------------------------------------------------------------------------------------------------------------------------------------------------------------------------------------------------------------------------------------------------------------------------------------------------------------------------------------------------------------------------------------------------------------------------------------------------------------------------------------------------------------------------------------------------------------------------------------------------------------------------------------------------|--------------------------------------------------------------------------------------------------------------------------------------------------------------------------------------------------------------------------------------------------------------------------------------------------------------------------------------------------------------------------------------------------------------------------------------------------------------------------------------------------------------------------------------------------------------------------------------------------------------------------------------------------------------------------------------------------------------------------------------------------------------------------------------------------------------------------------------------------------------------------------------------------------------------------------------------------------------------------------------------------------------------------------------------------------------------------------------------------------------------------------------------------------------------------------------------------------------------------------------------------------------------------------------------------------------------------------------------------------------------------------------------------------------------------------------------------------------------------------------------------------------------------------------------------------------------------------------------------------------------------------------------------------------------------------------------------------------------------------------------------------------------------------------------------------------------------------------------------------------------------------------------------------------------------------------------------------------------------------------------------------------------------------------------------------------------------------------------------------------------------------|---------------------------------------------------------------------------------------------------------------------------------------------------------------------------------------------------------------------------------------------------------------------------------------------------------------------------------------------------------------------------------------------------------------------------------------------------------------------------------------------------------------------------------------------------------------------------------------------------------------------------------------------------------------------------------------------------------------------------------------------------------------------------------------------------------------------------------------------------------------------------------------------------------------------------------------------------------------------------------------------------------------------------------------------------------------------------------------------------------------------------------------------------------------------------------------------------------------------------------------------------------------------------------------------------------------------------------|-----------------------------------------------------------------------------------------------------------------------------------------------------------------------------------------------------------------------------|--------------------------------------------------------------------------------------------------------------------------------------------------------------------------------------------------------------------------------------------------------------------------------------------------------------------------------------------------------------------------------------------------------------------------------------------------------------------------------------------------------------------------------------------------------------------------------------------------------------------------------------------------------------------------------------------------------------------------------------------------------------------------------------------------------------------------------------------------------------------------------------------------------------------------------------------------------------------------------------------------------------------------------------------------------------------------------------------------------------------------------------------------------------------------------------------------------------------------------------------------------------------------------------------------------------------------------------------------------------------------------------------------------------------------------------------------------------------------------------------------------------------------------------------------------------------------------------------------------------------------------------------------------------------------------------------------------------------------------------------------------------------------------------------------------------------------------------------------------------------------------------------------------------------------------------------------------------------------------------------------------------------------------------------------------------------------------------------------------------------------------|--------------------------------------------------------------------------------------------------------------------------------------------------------------------------------------------------------------------------------------------------------------------------------------------------------------------------------------------------------------------------------------------------------------------------------------------------------------------------------------------------------------------------------------------------------------------------------------------------------------------------------------------------------------------------------------------------------------------------------------------------------------------------------------------------------------------------------------------------------------------------------------------------------------------------------------------------------------------------------------------------------------------------------------------------------------------------------------------------------------------------------------------------------------------------------------------------------------------------------------------------------------------------------------------------------------------------------------------------------------------------------------------------------------------------------------------------------------------------------------------------------------------------------------------------------------------------------------------------------------------------------------------------------------------------------------------------------------------------------------------------------------------------------------------------------------------------------------------------------------------------------------------------------------------------------------------------------------------------------------------------------------------------------------------------------------------------------------------------------------------------------|----------------------------|
| 25-28-125-021-0000 | 12134 S HALSTED ST | Owned by City - | M1-1 | 34 WEST PULLMAN | Unverified - | = |
| | 12220 S UNION AVE | Owned by City - | RS-3 | 34 WEST PULLMAN | Unverified - | - |
| 25-28-101-036-0000 | 11942 S UNION AVE | Owned by City - | RS-3 | 34 WEST PULLMAN | Unverified - | - |
| 25-16-214-013-0000 | 10539 S LA SALLE ST | Owned by City - | RS-3 | 34 ROSELAND | Unverified - | - |
| 25-16-402-009-0000 | 231 W 107TH PL | Owned by City - | RS-2 | 34 ROSELAND | Unverified - | _ |
| 25-16-406-033-0000 | 10736 S STATE ST | Owned by City - | RS-3 | 34 ROSELAND | Unverified - | _ |
| 25-16-411-012-0000 | | | RS-3 | 34 ROSELAND | Unverified - | |
| | 319 W 108TH PL | Owned by City - | | | | |
| 25-21-423-025-0000 | 11832 S PRINCETON AVE | Owned by City - | RS-3 | 34 WEST PULLMAN | Unverified - | = |
| 25-21-424-010-0000 | 11823 S PRINCETON AVE | Owned by City - | RS-3 | 34 WEST PULLMAN | Unverified - | - |
| 25-16-412-015-0000 | 215 W 108TH PL | Owned by City - | RS-3 | 34 ROSELAND | Unverified - | = |
| 25-16-416-001-0000 | 257 W 109TH ST | Owned by City - | RS-3 | 34 ROSELAND | Unverified - | - |
| 25-16-202-017-0000 | 105 W 103RD ST | Owned by City - | RS-3 | 34 ROSELAND | Unverified - | - |
| 25-21-320-003-0000 | 11747 S HALSTED ST | Owned by City - | RS-2 | 34 WEST PULLMAN | Unverified - | = |
| 25-16-209-034-0000 | 29 W 104TH PL | Owned by City - | RS-3 | 34 ROSELAND | Unverified - | _ |
| 25-16-427-006-0000 | 333 W 110TH PL | Owned by City - | RS-3 | 34 ROSELAND | Unverified - | _ |
| 25-16-428-006-0000 | 243 W 110TH PL | Owned by City - | RS-3 | 34 ROSELAND | Unverified - | _ |
| 25-29-209-037-0000 | 848 W 122ND ST | Owned by City - | PMD 10 | 34 WEST PULLMAN | Unverified - | |
| | | | | | | - |
| 25-28-110-008-0000 | 12021 S UNION AVE | Owned by City - | RS-3 | 34 WEST PULLMAN | | - |
| 25-21-229-053-0000 | 63 W 114TH ST | Owned by City - | RS-3 | 34 ROSELAND | Verified | 10/8/2002 - |
| 25-19-206-017-0000 | 1601 W PRYOR AVE | Owned by City - | RM-5 | 34 MORGAN PARK | Verified | 9/28/1996 - |
| 25-28-110-022-0000 | 643 W 120TH ST | Owned by City - | RT-4 | 34 WEST PULLMAN | Verified | 8/18/1999 - |
| 25-29-209-045-0000 | 12152 S GREEN ST | Owned by City - | PMD 10 | 34 WEST PULLMAN | Unverified - | - |
| 25-28-104-024-0000 | 558 W 120TH ST | Owned by City - | RT-4 | 34 WEST PULLMAN | Unverified - | - |
| 25-28-101-040-0000 | 11958 S UNION AVE | Owned by City - | RT-4 | 34 WEST PULLMAN | Unverified - | - |
| 25-28-109-002-0000 | 723 W 120TH ST | Owned by City - | RS-3 | 34 WEST PULLMAN | Unverified - | _ |
| 25-28-109-018-0000 | 12028 S UNION AVE | Owned by City - | RS-3 | 34 WEST PULLMAN | Unverified - | |
| | | | | | | - |
| 25-28-110-002-0000 | 653 W 120TH ST | Owned by City - | RT-4 | 34 WEST PULLMAN | Onvernica | = |
| 25-29-118-007-0000 | 12257 S ELIZABETH ST | Owned by City - | RS-2 | 34 WEST PULLMAN | Unverified - | - |
| 25-28-111-005-0000 | 12013 S LOWE AVE | Owned by City - | RS-3 | 34 WEST PULLMAN | Unverified - | = |
| 25-28-118-007-0000 | 12119 S UNION AVE | Owned by City - | RS-3 | 34 WEST PULLMAN | Unverified - | - |
| 25-17-320-010-0000 | 1235 W 109TH ST | Owned by City - | RS-3 | 34 MORGAN PARK | Verified | 7/18/2006 - |
| 25-16-213-024-0000 | 10563 S WENTWORTH AVE | Owned by City - | RS-3 | 34 ROSELAND | Unverified - | - |
| 25-16-213-045-0000 | 10534 S LA SALLE ST | Owned by City - | RS-3 | 34 ROSELAND | Unverified - | - |
| 25-21-403-021-0000 | 11541 S YALE AVE | Owned by City - | RS-3 | 34 WEST PULLMAN | Unverified - | _ |
| 25-16-215-029-0000 | 10500 S LAFAYETTE AVE | Owned by City - | RS-3 | 34 ROSELAND | Unverified - | - |
| | | | | | | - |
| 25-16-404-028-0000 | 10728 S PERRY AVE | Owned by City - | RS-3 | 34 ROSELAND | Unverified - | - |
| 25-20-102-040-0000 | 1428 W 112TH ST | Owned by City - | RS-2 | 34 MORGAN PARK | Unverified - | - |
| 25-21-200-017-0000 | 334 W 111TH PL | Owned by City - | RS-3 | 34 ROSELAND | Unverified - | - |
| 25-21-200-023-0000 | 314 W 111TH PL | Owned by City - | RS-3 | 34 ROSELAND | Unverified - | = |
| 25-20-113-021-0000 | 11307 S LAFLIN ST | Owned by City - | RS-2 | 34 MORGAN PARK | Unverified - | - |
| 25-16-419-029-0000 | 304 W 110TH ST | Owned by City - | RS-3 | 34 ROSELAND | Unverified - | _ |
| 25-16-420-017-0000 | 217 W 109TH PL | Owned by City - | RS-3 | 34 ROSELAND | Unverified - | _ |
| | | | | | | - |
| 25-16-420-038-0000 | 218 W 110TH ST | Owned by City - | RS-3 | 34 ROSELAND | Unverified - | = |
| 25-16-420-039-0000 | 212 W 110TH ST | Owned by City - | RS-3 | 34 ROSELAND | Unverified - | - |
| 25-21-206-004-0000 | 137 W 111TH PL | Owned by City - | RS-3 | 34 ROSELAND | Unverified - | = |
| 25-16-202-008-0000 | 135 W 103RD ST | Owned by City - | RS-3 | 34 ROSELAND | Unverified - | - |
| 25-16-202-064-0000 | 36 W 103RD PL | Owned by City - | RS-3 | 34 ROSELAND | Unverified - | = |
| 25-16-426-031-0000 | 11002 S STATE ST | Owned by City - | RS-3 | 34 ROSELAND | Unverified - | _ |
| 25-16-426-040-0000 | 15 W 110TH ST | Owned by City - | RS-3 | 34 ROSELAND | Unverified - | - |
| 25-16-423-023-0000 | 338 W 110TH PL | Owned by City - | RS-3 | 34 ROSELAND | Unverified - | _ |
| 25-28-101-027-0000 | 11920 S UNION AVE | Owned by City - | RS-3 | 34 WEST PULLMAN | Unverified - | |
| | | | | | | 4/25/2002 - |
| 25-28-111-003-0000 | 615 W 120TH ST | Owned by City - | RT-4 | 34 WEST PULLMAN | Verified | ,,, |
| 25-19-414-035-0000 | 11848 S WATKINS AVE | Owned by City - | RS-2 | 34 MORGAN PARK | Verified | 1/30/2013 - |
| 25-21-106-006-0000 | 437 W 111TH ST | Owned by City - | C1-1 | 34 ROSELAND | Verified | 1/27/2004 - |
| 25-16-427-001-0000 | 356 W 111TH ST | Owned by City - | M1-1 | 34 ROSELAND | Unverified - | - |
| | | | DC 2 | | Varified | 3/3/2009 - |
| 25-16-426-045-0000 | 11011 S PERRY AVE | Owned by City - | RS-3 | 34 ROSELAND | Verified | |
| | | Owned by City - Owned by City - | RS-3 | | | |
| 25-16-422-037-0000 | 10948 S STATE ST | Owned by City - | RS-3 | 34 ROSELAND | Partially Verified | 7/14/2010 - |
| 25-16-422-037-0000 25-29-209-035-0000 | 10948 S STATE ST 854 W 122ND ST | Owned by City - Owned by City - | RS-3 PMD 10 | 34 ROSELAND 34 WEST PULLMAN | Partially Verified Unverified - | |
| 25-16-422-037-0000 25-29-209-035-0000 25-29-209-046-0000 | 10948 S STATE ST 854 W 122ND ST 12156 S GREEN ST | Owned by City - Owned by City - Owned by City - | RS-3 PMD 10 PMD 10 | 34 ROSELAND 34 WEST PULLMAN 34 WEST PULLMAN | Partially Verified Unverified - Unverified - | |
| 25-16-422-037-0000 25-29-209-035-0000 25-29-209-046-0000 25-29-209-007-0000 | 10948 S STATE ST 854 W 122ND ST 12156 S GREEN ST 12123 S PEORIA ST | Owned by City - Owned by City - Owned by City - Owned by City - | RS-3 PMD 10 PMD 10 PMD 10 | 34 ROSELAND 34 WEST PULLMAN 34 WEST PULLMAN 34 WEST PULLMAN | Partially Verified Unverified - Unverified - Unverified - | 7/14/2010 - - - - |
| 25-16-422-037-0000 25-29-209-035-0000 25-29-209-046-0000 25-29-209-007-0000 25-16-215-014-0000 | 10948 S STATE ST 854 W 122ND ST 12156 S GREEN ST 12123 S PEORIA ST 10545 S PERRY AVE | Owned by City - | RS-3 PMD 10 PMD 10 PMD 10 RS-3 | 34 ROSELAND 34 WEST PULLMAN 34 WEST PULLMAN 34 WEST PULLMAN 34 ROSELAND | Partially Verified Unverified - Unverified - Unverified - Verified | |
| 25-16-422-037-0000 25-29-209-035-0000 25-29-209-046-0000 25-29-209-007-0000 25-16-215-014-0000 25-28-102-017-0000 | 10948 S STATE ST 854 W 122ND ST 12156 S GREEN ST 12123 S PEORIA ST 1054S S PERRY AVE 11935 S UNION AVE | Owned by City - | RS-3 PMD 10 PMD 10 PMD 10 RS-3 RS-3 | 34 ROSELAND 34 WEST PULLMAN 34 WEST PULLMAN 34 WEST PULLMAN 34 ROSELAND 34 WEST PULLMAN | Partially Verified Unverified - Unverified - Unverified - Verified Unverified - | 7/14/2010 - - - - |
| 25-16-422-037-0000 25-29-209-035-0000 25-29-209-046-0000 25-29-209-007-0000 25-16-215-014-0000 | 10948 S STATE ST 854 W 122ND ST 12156 S GREEN ST 12123 S PEORIA ST 10545 S PERRY AVE | Owned by City - | RS-3 PMD 10 PMD 10 PMD 10 RS-3 | 34 ROSELAND 34 WEST PULLMAN 34 WEST PULLMAN 34 WEST PULLMAN 34 ROSELAND | Partially Verified Unverified - Unverified - Unverified - Verified | 7/14/2010 - - - - |
| 25-16-422-037-0000 25-29-209-035-0000 25-29-209-046-0000 25-29-209-007-0000 25-16-215-014-0000 25-28-102-017-0000 | 10948 S STATE ST 854 W 122ND ST 12156 S GREEN ST 12123 S PEORIA ST 1054S S PERRY AVE 11935 S UNION AVE | Owned by City - | RS-3 PMD 10 PMD 10 PMD 10 RS-3 RS-3 | 34 ROSELAND 34 WEST PULLMAN 34 WEST PULLMAN 34 WEST PULLMAN 34 ROSELAND 34 WEST PULLMAN | Partially Verified Unverified - Unverified - Unverified - Verified Unverified - | 7/14/2010 - - - - |
| 25-16-422-037-0000 25-29-209-035-0000 25-29-209-046-0000 25-29-209-007-0000 25-16-215-014-0000 25-28-102-017-0000 25-28-102-017-0000 | 10948 S STATE ST 854 W 122ND ST 12156 S GREEN ST 12123 S PEORIA ST 10545 S PERRY AVE 11935 S UNION AVE 12022 S LOWE AVE | Owned by City - | RS-3 PMD 10 PMD 10 PMD 10 RS-3 RS-3 RS-3 | 34 ROSELAND 34 WEST PULLMAN 34 WEST PULLMAN 34 WEST PULLMAN 34 ROSELAND 34 WEST PULLMAN 34 WEST PULLMAN | Partially Verified Unverified - Unverified - Unverified - Verified Unverified - Unverified - Unverified - | 7/14/2010 - - - - |
| 25-16-422-037-0000 25-29-209-035-0000 25-29-209-046-0000 25-29-209-007-0000 25-16-215-014-0000 25-28-102-017-0000 25-28-110-031-0000 25-29-202-016-0000 | 10948 S STATE ST 854 W 122ND ST 12156 S GREEN ST 12123 S PEORIA ST 10545 S PERRY AVE 11935 S UNION AVE 12022 S LOWE AVE 846 W 120TH ST | Owned by City - | RS-3 PMD 10 PMD 10 PMD 10 RS-3 RS-3 RS-3 PMD 10 PMD 10 | 34 ROSELAND 34 WEST PULLMAN 34 WEST PULLMAN 34 WEST PULLMAN 34 ROSELAND 34 WEST PULLMAN 34 WEST PULLMAN 34 WEST PULLMAN | Partially Verified Unverified - Unverified - Unverified - Verified Unverified - Unverified - Unverified - Unverified - | 7/14/2010 - - - - |
| 25-16-422-037-0000 25-29-209-035-0000 25-29-209-046-0000 25-29-209-007-0000 25-16-215-014-0000 25-28-102-017-0000 25-28-10-031-0000 25-29-210-008-0000 | 10948 S STATE ST 854 W 122ND ST 12156 S GREEN ST 12123 S PEORIA ST 10545 S PERRY AVE 11935 S UNION AVE 12022 S LOWE AVE 846 W 120TH ST 12121 S GREEN ST | Owned by City - | RS-3 PMD 10 PMD 10 PMD 10 RS-3 RS-3 RS-3 | 34 ROSELAND 34 WEST PULLMAN 34 WEST PULLMAN 34 WEST PULLMAN 34 ROSELAND 34 WEST PULLMAN | Partially Verified Unverified - Unverified - Unverified - Verified Unverified - Unverified - Unverified - Unverified - Unverified - Unverified - | 7/14/2010 |
| 25-16-422-037-0000 25-29-209-035-0000 25-29-209-046-0000 25-29-209-007-0000 25-16-215-014-0000 25-28-110-031-0000 25-29-202-016-0000 25-29-210-005-0000 25-19-210-005-0000 25-19-210-005-0000 | 10948 S STATE ST 854 W 122ND ST 12156 S GREEN ST 12123 S PEORIA ST 10545 S PERRY AVE 11935 S UNION AVE 12022 S LOWE AVE 846 W 120TH ST 12121 S GREEN ST 10730 S PERRY AVE 11312 S HOMEWOOD AVE | Owned by City - | RS-3 PMD 10 PMD 10 PMD 10 RS-3 RS-3 RS-3 PMD 10 PMD 10 RS-3 RS-3 | 34 ROSELAND 34 WEST PULLMAN 34 WEST PULLMAN 34 WEST PULLMAN 34 ROSELAND 34 WEST PULLMAN 34 ROSELAND 34 MORGAN PARK | Partially Verified Unverified - Unverified - Unverified - Verified - Unverified - Unverified - Unverified - Unverified - Unverified - Verified Verified | 7/14/2010 |
| 25-16-422-037-0000 25-29-209-035-0000 25-29-209-046-0000 25-29-209-007-0000 25-16-215-014-0000 25-28-102-017-0000 25-28-110-031-0000 25-29-210-008-0000 25-19-210-008-0000 25-19-210-008-0000 25-19-210-008-0000 25-28-101-028-0000 25-28-101-028-0000 | 10948 S STATE ST 854 W 122ND ST 12156 S GREEN ST 12123 S PEORIA ST 12123 S PEORIA ST 10545 S PERRY AVE 11935 S UNION AVE 12022 S LOWE AVE 846 W 120TH ST 12121 S GREEN ST 10730 S PERRY AVE 11312 S HOMEWOOD AVE 11924 S UNION AVE | Owned by City - | RS-3 PMD 10 PMD 10 PMD 10 RS-3 RS-3 RS-3 PMD 10 PMD 10 RS-3 RS-3 RS-3 | 34 ROSELAND 34 WEST PULLMAN 34 WEST PULLMAN 34 WEST PULLMAN 34 ROSELAND 34 WEST PULLMAN 34 MOSELAND 34 MOSELAND 34 MORGAN PARK 34 WEST PULLMAN | Partially Verified Unverified - Unverified - Unverified - Verified Unverified - Unverified - Unverified - Unverified - Verified Verified Unverified - Verified Unverified - Verified Unverified | 7/14/2010 |
| 25-16-422-037-0000 25-29-209-035-0000 25-29-209-046-0000 25-29-209-007-0000 25-16-215-014-0000 25-28-102-017-0000 25-28-110-031-0000 25-29-202-016-0000 25-29-210-008-0000 25-16-404-029-0000 25-19-222-006-00000 25-28-110-028-0000 25-28-110-028-0000 25-28-110-1028-0000 | 10948 S STATE ST 854 W 122ND ST 12156 S GREEN ST 12123 S PEORIA ST 10545 S PERRY AVE 11935 S UNION AVE 12022 S LOWE AVE 846 W 120TH ST 12121 S GREEN ST 10730 S PERRY AVE 11312 S HOMEWOOD AVE 11324 S UNION AVE 755 W 118TH ST | Owned by City - | RS-3 PMD 10 PMD 10 RS-3 RS-3 PMD 10 PMD 10 RS-3 RS-3 RS-3 RS-3 C1-1 | 34 ROSELAND 34 WEST PULLMAN 34 WEST PULLMAN 34 WEST PULLMAN 36 ROSELAND 36 WEST PULLMAN 36 ROSELAND 36 MORGAN PARK 36 WEST PULLMAN 37 WEST PULLMAN 38 WEST PULLMAN | Partially Verified Unverified - Unverified - Unverified - Verified - Unverified - Unverified - Unverified - Unverified - Verified - Unverified - Verified Verified Verified Unverified - Unverified - Unverified - Unverified - Unverified - | 7/14/2010 |
| 25-16-422-037-0000 25-29-209-035-0000 25-29-209-046-0000 25-29-209-007-0000 25-16-215-014-0000 25-28-110-031-0000 25-28-110-031-0000 25-29-202-016-0000 25-29-202-016-0000 25-19-222-006-0000 25-19-222-006-0000 25-28-101-028-0000 25-21-2002-00000 25-21-2002-00000 25-21-2002-00000000000000000000000000000 | 10948 S STATE ST 854 W 122ND ST 12126 S GREEN ST 12123 S PEORIA ST 10545 S PERRY AVE 11935 S UNION AVE 12022 S LOWE AVE 846 W 120TH ST 12121 S GREEN ST 10730 S PERRY AVE 11312 S HOMEWOOD AVE 11924 S UNION AVE 755 W 118TH ST 344 W 116TH ST | Owned by City - | RS-3 PMD 10 PMD 10 PMD 10 RS-3 RS-3 PMD 10 PMD 10 PMD 10 RS-3 RS-3 RS-3 RS-3 RS-3 | 34 ROSELAND 34 WEST PULLMAN 34 MORGAN PARK 34 WEST PULLMAN 34 WEST PULLMAN 34 WEST PULLMAN 34 WEST PULLMAN | Partially Verified Unverified - Unverified - Unverified - Verified - Unverified - Unverified - Unverified - Verified - Verified Verified - Verified Verified Unverified - | 7/14/2010 |
| 25-16-422-037-0000 25-29-209-035-0000 25-29-209-046-0000 25-29-209-007-0000 25-16-215-014-0000 25-28-102-017-0000 25-28-110-031-0000 25-29-210-008-0000 25-19-210-008-0000 25-19-210-008-0000 25-28-101-028-0000 25-28-101-028-0000 25-28-101-028-0000 25-28-101-028-0000 25-21-327-002-0000 25-21-327-002-0000 25-21-327-002-0000 | 10948 S STATE ST 854 W 122ND ST 12156 S GREEN ST 12125 S PEORIA ST 10545 S PERRY AVE 11935 S UNION AVE 12022 S LOWE AVE 846 W 120TH ST 12121 S GREEN ST 10730 S PERRY AVE 11312 S HOMEWOOD AVE 11924 S UNION AVE 755 W 118TH ST 344 W 116TH ST 10565 S WENTWORTH AVE | Owned by City - | RS-3 PMD 10 PMD 10 RS-3 RS-3 PMD 10 PMD 10 PS-3 RS-3 RS-3 RS-3 RS-3 RS-3 RS-3 | 34 ROSELAND 34 WEST PULLMAN 34 WEST PULLMAN 34 WEST PULLMAN 34 ROSELAND 34 WEST PULLMAN 34 MOSELAND 34 MORGAN PARK 34 WEST PULLMAN | Partially Verified Unverified - Verified - Verified Unverified - | 7/14/2010 |
| 25-16-422-037-0000 25-29-209-035-0000 25-29-209-046-0000 25-29-209-007-0000 25-16-215-014-0000 25-28-102-017-0000 25-28-110-031-0000 25-29-210-008-0000 25-16-404-029-0000 25-19-212-008-0000 25-21-21-028-0000 25-21-21-008-0000 25-21-327-002-0000 25-21-327-002-0000 25-21-327-002-0000 25-21-327-002-0000 25-21-327-002-0000 25-21-327-002-0000 25-21-327-002-0000 | 10948 S STATE ST 854 W 122ND ST 12156 S GREEN ST 12123 S PEORIA ST 10545 S PERRY AVE 11935 S UNION AVE 12022 S LOWE AVE 846 W 120TH ST 12121 S GREEN ST 10730 S PERRY AVE 11312 S HOMEWOOD AVE 11924 S UNION AVE 755 W 118TH ST 344 W 116TH ST 10565 S WENTWORTH AVE 11804 S PEORIA ST | Owned by City - | RS-3 PMD 10 PMD 10 PMD 10 RS-3 RS-3 RS-3 PMD 10 PMD 10 RS-3 RS-3 RS-3 RS-3 RS-3 RS-3 | 34 ROSELAND 34 WEST PULLMAN 34 WEST PULLMAN 34 WEST PULLMAN 36 ROSELAND 36 WEST PULLMAN 37 WEST PULLMAN 37 WEST PULLMAN 38 ROSELAND 38 WEST PULLMAN 39 WEST PULLMAN 30 WEST PULLMAN 30 WEST PULLMAN 31 WEST PULLMAN 31 WEST PULLMAN | Partially Verified Unverified - Verified Verified Unverified - | 7/14/2010 |
| 25-16-422-037-0000 25-29-209-045-0000 25-29-209-046-0000 25-29-209-007-0000 25-16-215-014-0000 25-28-102-017-0000 25-28-110-031-0000 25-29-202-016-0000 25-29-202-016-0000 25-19-202-006-0000 25-19-202-006-0000 25-21-302-006-0000 25-21-302-006-0000 25-21-302-006000 25-21-302-0060000 25-21-302-0060000 25-21-302-006000000 25-21-302-00600000000000000000000000000000000 | 10948 S STATE ST 854 W 122ND ST 12156 S GREEN ST 12123 S PEORIA ST 10545 S PERRY AVE 11935 S UNION AVE 12022 S LOWE AVE 846 W 120TH ST 12121 S GREEN ST 10730 S PERRY AVE 11312 S HOMEWOOD AVE 11924 S UNION AVE 755 W 118TH ST 344 W 116TH ST 10565 S WENTWOOTTH AVE 11804 S PEORIA ST 808 W 119TH ST | Owned by City - | RS-3 PMD 10 PMD 10 PMD 10 RS-3 RS-3 RS-3 PMD 10 PMD 10 PMD 10 PM5-3 RS-3 RS-3 C1-1 RS-3 RS-3 | 34 ROSELAND 34 WEST PULLMAN 34 MORGAN PARK 34 WEST PULLMAN | Partially Verified Unverified - Unverified - Unverified - Verified - Unverified - | 7/14/2010 |
| 25-16-422-037-0000 25-29-209-035-0000 25-29-209-046-0000 25-29-209-007-0000 25-16-215-014-0000 25-28-102-017-0000 25-28-110-031-0000 25-29-210-008-0000 25-16-404-029-0000 25-18-110-028-0000 25-28-110-028-0000 25-28-110-1028-0000 25-21-327-002-0000 25-21-327-002-0000 25-21-327-002-0000 25-21-327-002-0000 25-20-421-017-0000 25-20-421-031-0020 25-20-421-031-0000 25-20-421-031-0000 25-20-421-031-0000 | 10948 S STATE ST 854 W 122ND ST 12156 S GREEN ST 12125 S PEORIA ST 10545 S PERRY AVE 11935 S UNION AVE 12022 S LOWE AVE 846 W 120TH ST 12121 S GREEN ST 10730 S PERRY AVE 11312 S HOMEWOOD AVE 11924 S UNION AVE 755 W 118TH ST 144 W 116TH ST 10565 S WENTWORTH AVE 11804 S PEORIA ST 1080 W 119TH ST 10229 S UNION AVE | Owned by City - | RS-3 PMD 10 PMD 10 PMD 10 RS-3 RS-3 RS-3 PMD 10 PMD 10 RS-3 RS-3 C1-1 RS-3 RS-3 C1-1 RS-3 | 34 ROSELAND 34 WEST PULLMAN 34 WEST PULLMAN 34 WEST PULLMAN 34 ROSELAND 34 WEST PULLMAN 34 MOSELAND 34 MEST PULLMAN 34 WEST PULLMAN 34 ROSELAND 34 WEST PULLMAN | Partially Verified Unverified - Verified Verified Unverified - | 7/14/2010 |
| 25-16-422-037-0000 25-29-209-045-0000 25-29-209-046-0000 25-29-209-007-0000 25-16-215-014-0000 25-28-102-017-0000 25-28-110-031-0000 25-29-202-016-0000 25-29-202-016-0000 25-19-202-006-0000 25-19-202-006-0000 25-21-302-006-0000 25-21-302-006-0000 25-21-302-006000 25-21-302-0060000 25-21-302-0060000 25-21-302-006000000 25-21-302-00600000000000000000000000000000000 | 10948 S STATE ST 854 W 122ND ST 12156 S GREEN ST 12123 S PEORIA ST 10545 S PERRY AVE 11935 S UNION AVE 12022 S LOWE AVE 846 W 120TH ST 12121 S GREEN ST 10730 S PERRY AVE 11312 S HOMEWOOD AVE 11924 S UNION AVE 755 W 118TH ST 344 W 116TH ST 10565 S WENTWOOTTH AVE 11804 S PEORIA ST 808 W 119TH ST | Owned by City - | RS-3 PMD 10 PMD 10 PMD 10 RS-3 RS-3 RS-3 PMD 10 PMD 10 PMD 10 PM5-3 RS-3 RS-3 C1-1 RS-3 RS-3 | 34 ROSELAND 34 WEST PULLMAN 34 MORGAN PARK 34 WEST PULLMAN | Partially Verified Unverified - Unverified - Unverified - Verified - Unverified - | 7/14/2010 |
| 25-16-422-037-0000 25-29-209-035-0000 25-29-209-046-0000 25-29-209-007-0000 25-16-215-014-0000 25-28-102-017-0000 25-28-110-031-0000 25-29-210-008-0000 25-16-404-029-0000 25-18-110-028-0000 25-28-110-028-0000 25-28-110-1028-0000 25-21-327-002-0000 25-21-327-002-0000 25-21-327-002-0000 25-21-327-002-0000 25-20-421-017-0000 25-20-421-031-0020 25-20-421-031-0000 25-20-421-031-0000 25-20-421-031-0000 | 10948 S STATE ST 854 W 122ND ST 12156 S GREEN ST 12125 S PEORIA ST 10545 S PERRY AVE 11935 S UNION AVE 12022 S LOWE AVE 846 W 120TH ST 12121 S GREEN ST 10730 S PERRY AVE 11312 S HOMEWOOD AVE 11924 S UNION AVE 755 W 118TH ST 144 W 116TH ST 10565 S WENTWORTH AVE 11804 S PEORIA ST 1080 W 119TH ST 10229 S UNION AVE | Owned by City - | RS-3 PMD 10 PMD 10 PMD 10 RS-3 RS-3 RS-3 PMD 10 PMD 10 RS-3 RS-3 C1-1 RS-3 RS-3 C1-1 RS-3 | 34 ROSELAND 34 WEST PULLMAN 34 WEST PULLMAN 34 WEST PULLMAN 34 ROSELAND 34 WEST PULLMAN 34 MOSELAND 34 MEST PULLMAN 34 WEST PULLMAN 34 ROSELAND 34 WEST PULLMAN | Partially Verified Unverified - Verified Verified Unverified - | 7/14/2010 |
| 25-16-422-037-0000 25-29-209-035-0000 25-29-209-046-0000 25-29-209-007-0000 25-16-215-014-0000 25-28-102-017-0000 25-28-110-031-0000 25-29-210-008-0000 25-16-404-029-0000 25-19-222-006-00000 25-21-327-002-0000 25-21-327-002-0000 25-21-327-002-0000 25-21-327-002-0000 25-21-327-002-0000 25-21-327-002-0000 25-21-327-002-0000 25-21-327-002-0000 25-21-327-002-0000 25-20-328-008-0000 25-20-328-008-0000 25-20-328-008-0000 25-16-217-074-0000 | 10948 S STATE ST 854 W 122ND ST 12156 S GREEN ST 12123 S PEORIA ST 10545 S PERRY AVE 11935 S UNION AVE 12022 S LOWE AVE 846 W 120TH ST 12121 S GREEN ST 10730 S PERRY AVE 11312 S HOMEWOOD AVE 11312 S HOMEWOOD AVE 11924 S UNION AVE 755 W 118TH ST 344 W 116TH ST 10565 S WENTWORTH AVE 11804 S PEORIA ST 808 W 119TH ST 10229 S UNION AVE 216 W 107TH ST | Owned by City - | RS-3 PMD 10 PMD 10 PMD 10 RS-3 RS-3 RS-3 PMD 10 PMD 10 RS-3 RS-3 C1-1 RS-3 RS-3 C1-1 RS-3 RS-3 | 34 ROSELAND 34 WEST PULLMAN 34 WEST PULLMAN 34 WEST PULLMAN 36 ROSELAND 36 WEST PULLMAN 37 WEST PULLMAN 38 WEST PULLMAN 38 WEST PULLMAN 39 WEST PULLMAN 30 WEST PULLMAN 30 WEST PULLMAN 31 WEST PULLMAN 32 WEST PULLMAN 33 WEST PULLMAN 34 WASHINGTON HEIGHTS 36 ROSELAND | Partially Verified Unverified - | 7/14/2010 |
| 25-16-422-037-0000 25-29-209-035-0000 25-29-209-046-0000 25-29-209-007-0000 25-16-215-014-0000 25-28-102-017-0000 25-28-110-031-0000 25-29-210-008-0000 25-19-222-006-0000 25-19-222-006-0000 25-21-327-002-0000 25-21-327-002-0000 25-21-327-002-0000 25-21-327-002-0000 25-21-327-002-0000 25-21-327-002-0000 25-16-213-023-0000 25-16-213-023-0000 25-16-213-023-0000 25-16-217-074-0000 25-16-217-074-0000 25-16-306-026-0000 25-16-306-026-00000 25-16-11-036-026-00000 | 10948 S STATE ST 854 W 122ND ST 12125 S GREEN ST 12123 S PEORIA ST 12123 S PEORIA ST 10545 S PERRY AVE 11935 S UNION AVE 12022 S LOWE AVE 846 W 120TH ST 12121 S GREEN ST 10730 S PERRY AVE 11924 S UNION AVE 11924 S UNION AVE 755 W 118TH ST 344 W 116TH ST 10565 S WENTWORTH AVE 11804 S PEORIA ST 1808 W 119TH ST 10224 S EGGLESTON AVE | Owned by City - | RS-3 PMD 10 PMD 10 PMD 10 RS-3 RS-3 RS-3 PMD 10 RS-3 RS-3 C1-1 RS-3 RS-3 C1-1 RS-3 RS-3 C5-1 RS-2 RS-2 RS-2 RS-2 RS-2 | 34 ROSELAND 34 WEST PULLMAN 34 WEST PULLMAN 34 WEST PULLMAN 34 ROSELAND 36 WEST PULLMAN 37 WEST PULLMAN 38 WEST PULLMAN 39 WEST PULLMAN 30 WEST PULLMAN 30 WEST PULLMAN 31 WEST PULLMAN 32 WEST PULLMAN 33 WEST PULLMAN 34 WEST PULLMAN 35 WEST PULLMAN 36 WEST PULLMAN 37 WEST PULLMAN 38 WEST PULLMAN 39 WEST PULLMAN 30 WEST PULLMAN 30 WEST PULLMAN 31 WEST PULLMAN 32 WEST PULLMAN 33 WEST PULLMAN 34 WEST PULLMAN 35 WEST PULLMAN 36 WEST PULLMAN 37 WEST PULLMAN 38 WEST PULLMAN 39 WEST PULLMAN 30 WEST PULLMAN 30 WEST PULLMAN 31 WEST PULLMAN 32 WEST PULLMAN 33 WEST PULLMAN 34 WEST PULLMAN 35 WEST PULLMAN 36 WEST PULLMAN 37 WEST PULLMAN 37 WEST PULLMAN 38 WEST PULLMAN 39 WEST PULLMAN 30 WEST PULLMAN 31 WEST PULLMAN 32 WEST PULLMAN 33 WEST PULLMAN 34 WEST PULLMAN 35 WEST PULLMAN 36 WEST PULLMAN 37 WEST PULLMAN 37 WEST PULLMAN 38 WEST PULLMAN 38 WEST PULLMAN 39 WEST PULLMAN 30 WEST PULLMAN | Partially Verified Unverified - Verified - Verified - Unverified - | 7/14/2010 |
| 25-16-422-037-0000 25-29-209-045-0000 25-29-209-046-0000 25-19-209-046-0000 25-16-215-014-0000 25-28-102-017-0000 25-28-110-031-0000 25-29-210-008-0000 25-16-404-029-0000 25-19-212-008-0000 25-21-327-002-0000 25-21-327-002-0000 25-21-327-002-0000 25-21-327-002-0000 25-21-327-002-0000 25-21-327-002-0000 25-21-36-21-302-30000 25-16-213-07-00000 25-16-213-07-00000 25-16-213-07-0000000000000000000000000000000000 | 10948 S STATE ST 854 W 122ND ST 12126 S GREEN ST 12123 S PEORIA ST 10545 S PERRY AVE 11935 S UNION AVE 12022 S LOWE AVE 846 W 120TH ST 12121 S GREEN ST 10730 S PERRY AVE 11312 S HOMEWOOD AVE 11312 S HOMEWOOD AVE 11924 S UNION AVE 755 W 118TH ST 344 W 116TH ST 10565 S WENTHOWTH AVE 11804 S PEORIA ST 808 W 119TH ST 10229 S UNION AVE 216 W 107TH ST 10724 S EGGLESTON AVE 11626 S VENTHOWTH AVE | Owned by City | RS-3 PMD 10 PMD 10 PMD 10 RS-3 RS-3 RS-3 PMD 10 PMD 10 RS-3 RS-3 C1-1 | 34 ROSELAND 34 WEST PULLMAN 34 WEST PULLMAN 34 WEST PULLMAN 36 ROSELAND 36 WEST PULLMAN 37 WEST PULLMAN 38 WEST PULLMAN 38 WEST PULLMAN 39 WEST PULLMAN 30 WEST PULLMAN 30 WEST PULLMAN 31 WEST PULLMAN 32 WEST PULLMAN 33 WEST PULLMAN 34 WEST PULLMAN 36 WEST PULLMAN 37 WEST PULLMAN 38 WEST PULLMAN | Partially Verified Unverified - | 7/14/2010 |
| 25-16-422-037-0000 25-29-209-035-0000 25-29-209-046-0000 25-29-209-007-0000 25-16-215-014-0000 25-28-102-017-0000 25-28-110-031-0000 25-29-209-016-0000 25-29-209-0000 25-16-404-029-0000 25-18-10-028-0000 25-21-327-002-0000 25-21-327-002-0000 25-21-410-035-0000 25-16-213-023-0000 25-16-213-023-0000 25-16-213-023-0000 25-16-213-023-0000 25-16-213-023-0000 25-16-213-023-0000 25-16-213-023-0000 25-16-213-023-0000 25-16-213-023-0000 25-16-213-023-0000 25-16-213-023-0000 25-16-213-023-0000 25-16-213-023-0000 25-16-214-11-029-0000 25-21-411-029-0000 25-21-426-038-0000 25-21-426-038-0000 | 10948 S STATE ST 854 W 122ND ST 12125 S GREEN ST 12123 S PEORIA ST 12123 S PEORIA ST 12123 S PEORIA ST 10545 S PERRY AVE 11935 S UNION AVE 12022 S LOWE AVE 846 W 120TH ST 12121 S GREEN ST 10730 S PERRY AVE 11932 S HOMEWOOD AVE 11924 S UNION AVE 755 W 118TH ST 344 W 116TH ST 10565 S WENTWORTH AVE 11804 S PEORIA ST 10229 S UNION AVE 216 W 107TH ST 10724 S EGGLESTON AVE 11626 S WENTWORTH AVE 1152 W 119TH ST 11818 S PERRY AVE | Owned by City - | RS-3 PMD 10 PMD 10 PMD 10 RS-3 RS-3 RS-3 PMD 10 PMD 10 RS-3 RS-3 C1-1 RS-3 RS-3 C1-1 RS-2 RS-2 RS-2 RS-2 RS-3 B1-1 RS-3 | 34 ROSELAND 34 WEST PULLMAN 34 WEST PULLMAN 34 WEST PULLMAN 34 ROSELAND 34 WEST PULLMAN | Partially Verified Unverified - | 7/14/2010 |
| 25-16-422-037-0000 25-29-209-035-0000 25-29-209-046-0000 25-29-209-007-0000 25-16-215-014-0000 25-28-102-017-0000 25-28-110-031-0000 25-29-210-008-0000 25-19-222-006-0000 25-19-222-006-0000 25-21-327-002-0000 25-21-327-002-0000 25-21-327-002-0000 25-21-327-002-0000 25-21-327-002-0000 25-21-327-002-0000 25-21-327-002-0000 25-21-327-002-0000 25-21-327-002-0000 25-21-410-038-0000 25-16-217-074-0000 25-21-426-038-0000 25-21-426-038-0000 25-21-427-019-0000 25-21-427-019-0000 25-21-427-019-0000 | 10948 S STATE ST 854 W 122ND ST 12125 S GREEN ST 12125 S PEORIA ST 10545 S PERRY AVE 11935 S UNION AVE 12022 S LOWE AVE 846 W 120TH ST 12121 S GREEN ST 10730 S PERRY AVE 11312 S HOMEWOOD AVE 11924 S UNION AVE 755 W 118TH ST 344 W 116TH ST 10565 S WENTWORTH AVE 11804 S PEORIA ST 808 W 119TH ST 10724 S EGGLESTON AVE 11626 S WENTWORTH AVE 1152 W 119TH ST 11818 S PERRY AVE 244 W 111TH PL | Owned by City - | RS-3 PMD 10 PMD 10 PMD 10 RS-3 RS-3 RS-3 PMD 10 RS-3 RS-3 C1-1 RS-3 RS-3 C1-1 RS-2 RS-2 RS-2 RS-2 RS-2 RS-2 RS-2 RS-3 B1-1 RS-3 RS-3 RS-3 | 34 ROSELAND 34 WEST PULLMAN 34 WEST PULLMAN 34 WEST PULLMAN 34 ROSELAND 34 WEST PULLMAN | Partially Verified Unverified - Verified - Verified - Unverified - | 7/14/2010 |
| 25-16-422-037-0000 25-29-209-045-0000 25-29-209-046-0000 25-29-209-007-0000 25-16-215-014-0000 25-28-102-017-0000 25-28-110-031-0000 25-29-210-008-0000 25-16-404-029-0000 25-19-212-008-0000 25-21-327-002-0000 25-21-327-002-0000 25-21-327-002-0000 25-21-327-002-0000 25-21-327-002-0000 25-21-327-002-0000 25-21-327-002-0000 25-21-327-002-0000 25-21-327-002-0000 25-21-400-035-00000 25-16-213-07-00000 25-21-4101-00000 25-21-41029-00000 25-21-41029-00000 25-21-41029-00000 25-21-41029-00000 25-21-41029-00000 25-21-41020-00000 25-21-41020-00000 25-21-41020-00000 25-21-41020-000000 25-21-41020-000000 25-21-41020-000000000000000000000000000000 | 10948 S STATE ST 854 W 122ND ST 12126 S GREEN ST 12123 S PEORIA ST 10545 S PERRY AVE 11935 S UNION AVE 12022 S LOWE AVE 846 W 120TH ST 12121 S GREEN ST 10730 S PERRY AVE 11312 S HOMEWOOD AVE 11312 S HOMEWOOD AVE 11312 S HOMEWOOD AVE 11324 S UNION AVE 755 W 118TH ST 344 W 116TH ST 10565 S WENTWORTH AVE 11804 S PEORIA ST 808 W 119TH ST 10229 S UNION AVE 216 W 107TH ST 10724 S EGGLESTON AVE 11526 S WENTWORTH AVE 152 W 119TH ST 11818 S PERRY AVE 244 W 111TH PL 10856 S WENTWORTH AVE | Owned by City | RS-3 PMD 10 PMD 10 PMD 10 RS-3 RS-3 RS-3 PMD 10 RS-3 RS-3 PMD 10 RS-3 RS-3 C1-1 RS-2 RS-2 RS-2 RS-2 RS-2 RS-3 RS-3 RS-3 RS-3 RS-3 RS-3 RS-3 RS-3 | 34 ROSELAND 34 WEST PULLMAN 34 WEST PULLMAN 34 WEST PULLMAN 36 ROSELAND 36 ROSELAND 37 WEST PULLMAN 36 WEST PULLMAN 37 WEST PULLMAN 37 WEST PULLMAN 38 WEST PULLMAN 39 WEST PULLMAN 30 WEST PULLMAN 30 WEST PULLMAN 31 WEST PULLMAN 31 WEST PULLMAN 32 WEST PULLMAN 33 WEST PULLMAN 34 WEST PULLMAN 34 WEST PULLMAN 36 WEST PULLMAN 37 WEST PULLMAN 37 WEST PULLMAN 38 WEST PULLMAN 39 ROSELAND 31 ROSELAND | Partially Verified Unverified - | 7/14/2010 |
| 25-16-422-037-0000 25-29-209-035-0000 25-29-209-046-0000 25-29-209-007-0000 25-16-215-014-0000 25-28-102-017-0000 25-28-110-031-0000 25-29-210-008-0000 25-19-222-006-0000 25-19-222-006-0000 25-28-101-028-0000 25-21-327-002-0000 25-21-327-002-0000 25-21-400-035-0000 25-21-400-035-0000 25-21-400-0000 25-21-411-029-0000 25-21-411-029-0000 25-21-411-029-0000 25-21-421-038-0000 25-21-421-038-0000 25-21-421-038-0000 25-21-421-038-0000 25-21-421-038-0000 25-21-421-038-0000 25-21-421-038-0000 25-21-421-038-0000 25-21-421-038-0000 25-21-421-038-0000 25-21-421-040-0000 25-21-441-040-0000 25-16-414-040-0000 25-16-414-040-0000 | 10948 S STATE ST 854 W 122ND ST 12126 S GREEN ST 12123 S PEORIA ST 10545 S PERRY AVE 11935 S UNION AVE 12022 S LOWE AVE 846 W 120TH ST 12121 S GREEN ST 10730 S PERRY AVE 11924 S UNION AVE 11924 S UNION AVE 755 W 118TH ST 344 W 116TH ST 10565 S WENTWORTH AVE 11804 S PEORIA ST 10229 S UNION AVE 216 W 107TH ST 10724 S EGGLESTON AVE 11526 S WENTWORTH AVE 11528 S PERRY AVE 244 W 111TH PL 10856 S WENTWORTH AVE | Owned by City - | RS-3 PMD 10 PMD 10 PMD 10 RS-3 RS-3 RS-3 PMD 10 RS-3 RS-3 RS-3 C1-1 RS-3 RS-3 C1-1 RS-2 RS-2 RS-2 RS-2 RS-3 B1-1 RS-3 RS-3 RS-3 RS-3 RS-3 RS-3 RS-3 RS-3 | 34 ROSELAND 34 WEST PULLMAN 34 WEST PULLMAN 34 WEST PULLMAN 34 ROSELAND 34 WEST PULLMAN 34 MOSELAND 36 MOSELAND 37 WEST PULLMAN 38 WEST PULLMAN 39 WEST PULLMAN 30 WEST PULLMAN 30 WEST PULLMAN 31 WEST PULLMAN 32 WEST PULLMAN 34 WEST PULLMAN 36 WEST PULLMAN 37 WEST PULLMAN 38 WEST PULLMAN 39 WEST PULLMAN 30 WEST PULLMAN 30 WEST PULLMAN 31 WEST PULLMAN 32 WEST PULLMAN 33 WEST PULLMAN 34 ROSELAND 34 ROSELAND 34 ROSELAND | Partially Verified Unverified - Verified - Unverified - | 7/14/2010 |
| 25-16-422-037-0000 25-29-209-035-0000 25-29-209-046-0000 25-29-209-047-0000 25-16-215-014-0000 25-28-102-017-0000 25-28-110-031-0000 25-29-210-008-0000 25-16-404-029-0000 25-19-222-006-0000 25-21-327-002-0000 25-21-327-002-0000 25-21-327-002-0000 25-21-327-002-0000 25-21-327-002-0000 25-21-327-002-0000 25-16-213-023-0000 25-16-213-023-0000 25-16-211-023-0000 25-16-217-074-0000 25-16-217-074-0000 25-21-426-038-0000 25-21-427-019-0000 25-21-427-019-0000 25-21-427-019-0000 25-21-427-019-0000 25-21-427-019-0000 25-21-427-019-0000 25-21-427-019-0000 25-21-427-019-0000 25-21-427-019-0000 25-21-427-019-0000 25-21-410-023-0000 25-16-412-040-00000 25-16-412-040-00000 25-16-414-042-00000 25-16-414-041-00000 | 10948 S STATE ST 854 W 122ND ST 12126 S GREEN ST 12123 S PEORIA ST 10545 S PERRY AVE 11935 S UNION AVE 12022 S LOWE AVE 846 W 120TH ST 12121 S GREEN ST 10730 S PERRY AVE 11312 S HOMEWOOD AVE 11924 S UNION AVE 755 W 118TH ST 344 W 116TH ST 10565 S WENTWORTH AVE 11804 S PEORIA ST 808 W 119TH ST 10724 S EGGLESTON AVE 11626 S WENTWORTH AVE 11526 S GENTHORTH AVE 11526 S WENTWORTH AVE 11526 S WENTWORTH AVE 11527 S THE STEPPE S THE STEPP | Owned by City - | RS-3 PMD 10 PMD 10 PMD 10 RS-3 RS-3 RS-3 PMD 10 RS-3 RS-3 C1-1 RS-3 RS-3 C1-1 RS-2 RS-2 RS-2 RS-2 RS-2 RS-2 RS-3 B1-1 RS-3 RS-3 RS-3 RS-3 RS-3 RS-3 RS-3 RS-3 | 34 ROSELAND 34 WEST PULLMAN 34 WEST PULLMAN 34 WEST PULLMAN 34 ROSELAND 34 WEST PULLMAN 34 MOSELAND 34 MOSELAND 34 WEST PULLMAN 36 WEST PULLMAN 37 WEST PULLMAN 38 WEST PULLMAN 39 WEST PULLMAN 30 WEST PULLMAN 31 WEST PULLMAN 34 WEST PULLMAN 36 ROSELAND 36 ROSELAND 37 ROSELAND 37 ROSELAND 38 ROSELAND 38 ROSELAND 38 ROSELAND | Partially Verified Unverified - Verified - Verified - Unverified - | 7/14/2010 |
| 25-16-422-037-0000 25-29-209-035-0000 25-29-209-046-0000 25-29-209-007-0000 25-16-215-014-0000 25-28-102-017-0000 25-28-110-031-0000 25-29-210-008-0000 25-19-222-006-0000 25-19-222-006-0000 25-28-101-028-0000 25-21-327-002-0000 25-21-327-002-0000 25-21-400-035-0000 25-21-400-035-0000 25-21-400-0000 25-21-411-029-0000 25-21-411-029-0000 25-21-411-029-0000 25-21-421-038-0000 25-21-421-038-0000 25-21-421-038-0000 25-21-421-038-0000 25-21-421-038-0000 25-21-421-038-0000 25-21-421-038-0000 25-21-421-038-0000 25-21-421-038-0000 25-21-421-038-0000 25-21-421-040-0000 25-21-641-040-0000 25-16-414-023-0000 | 10948 S STATE ST 854 W 122ND ST 12126 S GREEN ST 12123 S PEORIA ST 10545 S PERRY AVE 11935 S UNION AVE 12022 S LOWE AVE 846 W 120TH ST 12121 S GREEN ST 10730 S PERRY AVE 11924 S UNION AVE 11924 S UNION AVE 755 W 118TH ST 344 W 116TH ST 10565 S WENTWORTH AVE 11804 S PEORIA ST 10229 S UNION AVE 216 W 107TH ST 10724 S EGGLESTON AVE 11526 S WENTWORTH AVE 11528 S PERRY AVE 244 W 111TH PL 10856 S WENTWORTH AVE | Owned by City - | RS-3 PMD 10 PMD 10 PMD 10 RS-3 RS-3 RS-3 PMD 10 RS-3 RS-3 RS-3 C1-1 RS-3 RS-3 C1-1 RS-2 RS-2 RS-2 RS-2 RS-3 B1-1 RS-3 RS-3 RS-3 RS-3 RS-3 RS-3 RS-3 RS-3 | 34 ROSELAND 34 WEST PULLMAN 34 WEST PULLMAN 34 WEST PULLMAN 34 ROSELAND 34 WEST PULLMAN 34 MOSELAND 36 MOSELAND 37 WEST PULLMAN 38 WEST PULLMAN 39 WEST PULLMAN 30 WEST PULLMAN 30 WEST PULLMAN 31 WEST PULLMAN 32 WEST PULLMAN 34 WEST PULLMAN 36 WEST PULLMAN 37 WEST PULLMAN 38 WEST PULLMAN 39 WEST PULLMAN 30 WEST PULLMAN 30 WEST PULLMAN 31 WEST PULLMAN 32 WEST PULLMAN 33 WEST PULLMAN 34 ROSELAND 34 ROSELAND 34 ROSELAND | Partially Verified Unverified - Verified - Unverified - | 7/14/2010 |
| 25-16-422-037-0000 25-29-209-035-0000 25-29-209-046-0000 25-29-209-047-0000 25-16-215-014-0000 25-28-102-017-0000 25-28-110-031-0000 25-29-210-008-0000 25-16-404-029-0000 25-19-222-006-0000 25-21-327-002-0000 25-21-327-002-0000 25-21-327-002-0000 25-21-327-002-0000 25-21-327-002-0000 25-21-327-002-0000 25-16-213-023-0000 25-16-213-023-0000 25-16-211-023-0000 25-16-217-074-0000 25-16-217-074-0000 25-21-426-038-0000 25-21-427-019-0000 25-21-427-019-0000 25-21-427-019-0000 25-21-427-019-0000 25-21-427-019-0000 25-21-427-019-0000 25-21-427-019-0000 25-21-427-019-0000 25-21-427-019-0000 25-21-427-019-0000 25-21-410-023-0000 25-16-412-040-00000 25-16-412-040-00000 25-16-414-042-00000 25-16-414-041-00000 | 10948 S STATE ST 854 W 122ND ST 12126 S GREEN ST 12123 S PEORIA ST 10545 S PERRY AVE 11935 S UNION AVE 12022 S LOWE AVE 846 W 120TH ST 12121 S GREEN ST 10730 S PERRY AVE 11312 S HOMEWOOD AVE 11924 S UNION AVE 755 W 118TH ST 344 W 116TH ST 10565 S WENTWORTH AVE 11804 S PEORIA ST 808 W 119TH ST 10724 S EGGLESTON AVE 11626 S WENTWORTH AVE 11526 S GENTHORTH AVE 11526 S WENTWORTH AVE 11526 S WENTWORTH AVE 11527 S THE STEPPE S THE STEPP | Owned by City - | RS-3 PMD 10 PMD 10 PMD 10 RS-3 RS-3 RS-3 PMD 10 RS-3 RS-3 C1-1 RS-3 RS-3 C1-1 RS-2 RS-2 RS-2 RS-2 RS-2 RS-2 RS-3 B1-1 RS-3 RS-3 RS-3 RS-3 RS-3 RS-3 RS-3 RS-3 | 34 ROSELAND 34 WEST PULLMAN 34 WEST PULLMAN 34 WEST PULLMAN 34 ROSELAND 34 WEST PULLMAN 34 MOSELAND 34 MOSELAND 34 WEST PULLMAN 36 WEST PULLMAN 37 WEST PULLMAN 38 WEST PULLMAN 39 WEST PULLMAN 30 WEST PULLMAN 31 WEST PULLMAN 34 WEST PULLMAN 36 ROSELAND 36 ROSELAND 37 ROSELAND 37 ROSELAND 38 ROSELAND 38 ROSELAND 38 ROSELAND | Partially Verified Unverified - Verified - Verified - Unverified - | 7/14/2010 |
| 25-16-422-037-0000 25-29-209-045-0000 25-29-209-046-0000 25-29-209-07-0000 25-16-215-014-0000 25-28-102-017-0000 25-28-110-031-0000 25-28-110-031-0000 25-29-210-008-0000 25-16-404-029-0000 25-13-22-005-0000 25-21-327-002-0000 25-21-327-002-0000 25-21-327-002-0000 25-21-327-002-0000 25-21-327-002-0000 25-21-327-002-0000 25-21-327-002-0000 25-16-213-008-0000 25-16-213-008-0000 25-16-213-008-0000 25-16-217-074-0000 25-16-213-012-00000 25-16-11-028-00000 25-21-410-028-00000 25-21-410-028-00000 25-21-410-028-00000 25-21-410-028-00000 25-21-410-028-00000 25-16-414-028-00000 25-16-414-019-00000 25-16-418-017-00000 25-16-418-017-000000 25-16-418-017-000000 25-16-418-017-000000000000000000000000000000000 | 10948 S STATE ST 854 W 122ND ST 12126 S GREEN ST 12123 S PEORIA ST 10545 S PERRY AVE 11935 S UNION AVE 12022 S LOWE AVE 846 W 120TH ST 12121 S GREEN ST 10730 S PERRY AVE 11312 S HOMEWOOD AVE 11312 S HOMEWOOD AVE 11924 S UNION AVE 755 W 118TH ST 344 W 116TH ST 10565 S WENTWORTH AVE 11804 S PEORIA ST 808 W 119TH ST 10229 S UNION AVE 216 W 107TH ST 10724 S EGGLESTON AVE 11526 S WENTWORTH AVE 11526 S WENTWORTH AVE 11818 S PERRY AVE 244 W 111TH PL 10856 S WENTWORTH AVE 20 W 109TH ST 309 W 109TH ST 309 W 109TH ST | Owned by City | RS-3 PMD 10 PMD 10 PMD 10 RS-3 RS-3 RS-3 PMD 10 RS-3 RS-3 PMD 10 RS-3 RS-3 C1-1 RS-3 RS-3 C1-1 RS-3 RS-3 C1-1 RS-2 RS-2 RS-2 RS-2 RS-2 RS-2 RS-3 RS-3 RS-3 RS-3 RS-3 RS-3 RS-3 RS-3 | 34 ROSELAND 34 WEST PULLMAN 34 WEST PULLMAN 34 WEST PULLMAN 36 ROSELAND 36 WEST PULLMAN 37 WEST PULLMAN 36 WEST PULLMAN 37 WEST PULLMAN 36 WEST PULLMAN 37 WEST PULLMAN 37 WEST PULLMAN 38 ROSELAND 38 ROSELAND 38 ROSELAND 38 ROSELAND 38 ROSELAND | Partially Verified Unverified - | 7/14/2010 |
| 25-16-422-037-0000 25-29-209-035-0000 25-29-209-046-0000 25-29-209-047-0000 25-16-215-014-0000 25-28-102-017-0000 25-28-110-031-0000 25-29-210-008-0000 25-19-222-006-0000 25-19-222-006-0000 25-19-222-006-0000 25-21-327-002-0000 25-21-327-002-0000 25-21-327-002-0000 25-21-327-002-0000 25-21-327-002-0000 25-21-410-035-0000 25-16-213-023-0000 25-16-213-023-0000 25-16-217-074-0000 25-16-217-074-0000 25-21-412-038-0000 25-21-412-038-0000 25-21-412-038-0000 25-21-412-038-0000 25-21-412-038-0000 25-21-412-040-0000 25-16-412-040-0000 25-16-412-040-0000 25-16-412-040-0000 25-16-412-040-0000 25-16-412-040-0000 25-16-412-040-0000 25-16-412-040-0000 25-16-412-040-0000 25-16-412-040-0000 25-16-412-040-0000 25-16-412-040-0000 25-16-412-040-0000 25-16-412-040-0000 25-16-412-040-0000 25-16-412-040-0000 25-16-412-040-0000 | 10948 S STATE ST 854 W 122ND ST 12126 S GREEN ST 12123 S PEORIA ST 10545 S PERRY AVE 11935 S UNION AVE 12022 S LOWE AVE 846 W 120TH ST 12121 S GREEN ST 10730 S PERRY AVE 11312 S HOMEWOOD AVE 11924 S UNION AVE 755 W 118TH ST 344 W 116TH ST 10565 S WENTWORTH AVE 11804 S PEORIA ST 808 W 119TH ST 10724 S EGGLESTON AVE 11626 S WENTWORTH AVE 11626 S WENTWORTH AVE 11528 S UNION AVE 125 W 119TH ST 11724 S EGGLESTON AVE 11626 S WENTWORTH AVE 126 W 119TH ST 11818 S PERRY AVE 244 W 111TH PL 10856 S WENTWORTH AVE 20 W 109TH ST 309 W 109TH ST 309 W 109TH ST 309 W 109TH ST 45 W 109TH ST 45 W 109TH ST 45 W 109TH ST 45 W 109TH ST | Owned by City | RS-3 PMD 10 PMD 10 PMD 10 RS-3 RS-3 RS-3 RS-3 PMD 10 RS-3 RS-3 C1-1 RS-3 RS-3 C1-1 RS-2 RS-2 RS-2 RS-2 RS-2 RS-2 RS-3 B1-1 RS-3 RS-3 RS-3 RS-3 RS-3 RS-3 RS-3 RS-3 | 34 ROSELAND 34 WEST PULLMAN 36 WEST PULLMAN 37 WEST PULLMAN 37 WEST PULLMAN 38 WEST PULLMAN 39 WEST PULLMAN 30 WEST PULLMAN 31 WEST PULLMAN 32 WEST PULLMAN 34 ROSELAND | Partially Verified Unverified - Verified - Verified - Unverified - | 7/14/2010 |
| 25-16-422-037-0000 25-29-209-035-0000 25-29-209-046-0000 25-29-209-007-0000 25-16-215-014-0000 25-28-102-017-0000 25-28-110-031-0000 25-29-2016-0000 25-29-210-008-0000 25-19-222-006-0000 25-19-222-006-0000 25-28-101-028-0000 25-21-407-00000 25-21-407-00000 25-21-407-00000 25-21-407-00000 25-21-407-00000 25-21-407-00000 25-21-407-00000 25-21-407-00000 25-21-407-00000 25-21-411-029-00000 25-21-411-029-00000 25-21-411-029-00000 25-21-427-019-00000 25-21-427-019-00000 25-21-427-019-00000 25-21-427-019-00000 25-21-427-019-0000000000000000000000000000000000 | 10948 S STATE ST 854 W 122ND ST 12126 S GREEN ST 12123 S PEORIA ST 10545 S PERRY AVE 11935 S UNION AVE 12022 S LOWE AVE 846 W 120TH ST 12712 S GREEN ST 10730 S PERRY AVE 11312 S HOMEWOOD AVE 11312 S HOMEWOOD AVE 11324 S HOMEWOOD AVE 11924 S UNION AVE 755 W 118TH ST 344 W 116TH ST 10565 S WENTWORTH AVE 11804 S PEORIA ST 808 W 119TH ST 10229 S UNION AVE 216 W 107TH ST 10724 S EGGLESTON AVE 11565 S WENTWORTH AVE 1152 W 119TH ST 11818 S PERRY AVE 244 W 111TH PL 10856 S WENTWORTH AVE 20 W 109TH ST 309 W 109TH ST 309 W 109TH ST 309 W 109TH ST 45 W 109TH PL 237 W 111TH PL 666 W 112TH ST 238 W 113TH ST | Owned by City | RS-3 PMD 10 PMD 10 PMD 10 RS-3 RS-3 PMD 10 PMD 10 RS-3 RS-3 PMD 10 RS-3 RS-3 RS-3 C1-1 RS-3 RS-3 RS-3 RS-3 RS-3 RS-3 RS-3 RS-3 | 34 ROSELAND 34 WEST PULLMAN 34 WEST PULLMAN 34 WEST PULLMAN 34 ROSELAND 35 WEST PULLMAN 36 WEST PULLMAN 36 WEST PULLMAN 37 WEST PULLMAN 36 WEST PULLMAN 37 WEST PULLMAN 38 WEST PULLMAN 39 WEST PULLMAN 30 WEST PULLMAN 30 WEST PULLMAN 31 WEST PULLMAN 30 WEST PULLMAN 31 WEST PULLMAN 32 WEST PULLMAN 34 WEST PULLMAN 36 WEST PULLMAN 37 WEST PULLMAN 38 WEST PULLMAN 39 WEST PULLMAN 30 WEST PULLMAN 30 WEST PULLMAN 31 WEST PULLMAN 32 WEST PULLMAN 33 WEST PULLMAN 34 WEST PULLMAN 36 WEST PULLMAN 37 WEST PULLMAN 38 WEST PULLMAN 39 WEST PULLMAN 30 WEST PULLMAN 30 WEST PULLMAN 31 WEST PULLMAN 32 WEST PULLMAN 33 WEST PULLMAN 34 WEST PULLMAN 35 WEST PULLMAN 36 WEST PULLMAN 37 WEST PULLMAN 37 WEST PULLMAN 38 WEST PULLMAN 39 WEST PULLMAN 30 WEST PULLMAN 30 WEST PULLMAN 31 WEST PULLMAN 32 WEST PULLMAN 33 WEST PULLMAN 34 WEST PULLMAN 35 WEST PULLMAN 36 WEST PULLMAN 37 WEST PULLMAN 37 WEST PULLMAN 38 WEST PULLMAN 39 WEST PULLMAN 30 WEST PULLMAN 30 WEST PULLMAN 31 WEST PULLMAN 32 WEST PULLMAN 33 WEST PULLMAN 34 WEST PULLMAN 35 WEST PULLMAN 36 WEST PULLMAN 37 WEST PULLMAN 37 WEST PULLMAN 38 WEST PULLMAN 39 WEST PULLMAN 30 WES | Partially Verified Unverified - Unverified - Unverified - Verified Unverified - | 7/14/2010 |
| 25-16-422-037-0000 25-29-209-035-0000 25-29-209-046-0000 25-29-209-007-0000 25-16-215-014-0000 25-28-102-017-0000 25-28-110-031-0000 25-28-110-031-0000 25-29-210-008-0000 25-19-2120-008-0000 25-19-2120-008-0000 25-21-327-002-0000 25-21-327-002-0000 25-21-327-002-0000 25-21-327-002-0000 25-21-327-002-0000 25-21-327-002-0000 25-21-327-002-0000 25-21-327-002-0000 25-21-327-002-0000 25-21-327-002-0000 25-21-327-002-0000 25-21-327-0000 25-21-327-0000 25-21-327-0000 25-21-411-029-0000 25-21-428-038-0000 25-21-428-038-0000 25-21-428-038-0000 25-21-428-038-0000 25-21-428-038-0000 25-21-21021-023-00000 25-21-21021-023-00000 25-21-21021-023-00000 25-21-21021-023-00000 25-21-21021-023-00000 25-21-2105-006-00000 25-21-2105-006-00000 25-21-2105-006-00000 25-21-21-207-021-00000 25-21-21-207-021-00000 25-21-21-303-008-00000 | 10948 S STATE ST 854 W 122ND ST 12125 S GREEN ST 12123 S PEORIA ST 10545 S PERRY AVE 11935 S UNION AVE 12022 S LOWE AVE 846 W 120TH ST 12121 S GREEN ST 10730 S PERRY AVE 11312 S HOMEWOOD AVE 11924 S UNION AVE 755 W 118TH ST 344 W 116TH ST 10565 S WENTWORTH AVE 11804 S PEORIA ST 10229 S UNION AVE 216 W 107TH ST 10724 S EGGLESTON AVE 11626 S WENTWORTH AVE 1128 W 119TH ST 11818 S PERRY AVE 244 W 111TH PL 10856 S WENTWORTH AVE 120 W 109TH ST 309 W 111TH PL 66 W 111TH PL 66 W 111TH PL 66 W 111TH ST 288 W 113TH ST 10717 S GLENROY AVE | Owned by City | RS-3 PMD 10 PMD 10 PMD 10 RS-3 RS-3 RS-3 PMD 10 RS-3 RS-3 RS-3 C1-1 RS-3 RS-3 C1-1 RS-2 RS-3 RS-3 C1-1 RS-2 RS-3 RS-3 RS-3 RS-3 RS-3 RS-3 RS-3 RS-3 | 34 ROSELAND 34 WEST PULLMAN 34 WEST PULLMAN 34 WEST PULLMAN 34 ROSELAND 34 WEST PULLMAN 34 WEST PULLMAN 34 WEST PULLMAN 34 WEST PULLMAN 36 WEST PULLMAN 36 WEST PULLMAN 37 WEST PULLMAN 37 WEST PULLMAN 38 WEST PULLMAN 39 WEST PULLMAN 30 WEST PULLMAN 30 WEST PULLMAN 31 WEST PULLMAN 32 WEST PULLMAN 33 WEST PULLMAN 34 WEST PULLMAN 34 WEST PULLMAN 36 WEST PULLMAN 37 WEST PULLMAN 38 WEST PULLMAN 39 WEST PULLMAN 30 WEST PULLMAN 31 WEST PULLMAN 31 WEST PULLMAN 32 WEST PULLMAN 33 WEST PULLMAN 34 WEST PULLMAN 36 ROSELAND 37 WEST PULLMAN 38 ROSELAND 39 WEST PULLMAN 39 WEST PULLMAN 30 WEST PULLMAN 31 WEST PULLMAN 32 WEST PULLMAN 33 WEST PULLMAN 34 WEST PULLMAN 36 ROSELAND 37 WEST PULLMAN 37 WEST PULLMAN 38 WEST PULLMAN 39 WEST PULLMAN 30 WEST PULLMAN 30 WEST PULLMAN 31 WEST PULLMAN 32 WEST PULLMAN 33 WEST PULLMAN 34 WOSELAND 35 WEST WEST WEST WEST WEST WEST WEST WEST | Partially Verified Unverified - | 7/14/2010 |
| 25-16-422-037-0000 25-29-209-035-0000 25-29-209-046-0000 25-29-209-047-0000 25-16-215-014-0000 25-28-102-017-0000 25-28-110-031-0000 25-29-210-008-0000 25-19-222-006-0000 25-19-222-006-0000 25-21-327-002-0000 25-21-327-002-0000 25-21-327-002-0000 25-21-327-002-0000 25-21-327-002-0000 25-21-327-002-0000 25-21-327-002-0000 25-21-327-002-0000 25-21-327-002-0000 25-21-327-002-0000 25-16-217-074-0000 25-21-426-038-0000 25-21-427-019-0000 25-21-427-019-0000 25-21-427-019-0000 25-21-427-019-0000 25-16-412-040-0000 25-16-412-040-0000 25-16-412-040-0000 25-16-412-012-0000 25-21-213-024-0000 25-21-213-024-00000 25-21-213-024-00000 25-21-21-3024-00000 25-21-213-024-00000 25-21-213-024-00000 25-21-213-024-00000 25-21-213-024-00000 25-21-213-024-00000 25-21-213-024-00000 25-21-213-008-00000 25-16-202-012-0000 | 10948 S STATE ST 854 W 122ND ST 12126 S GREEN ST 12123 S PEORIA ST 10545 S PERRY AVE 11935 S UNION AVE 12022 S LOWE AVE 846 W 120TH ST 12121 S GREEN ST 10730 S PERRY AVE 11312 S HOMEWOOD AVE 11924 S UNION AVE 755 W 118TH ST 344 W 116TH ST 10565 S WENTWORTH AVE 11804 S PEORIA ST 808 W 119TH ST 10724 S EGGLESTON AVE 11625 S UNION AVE 11626 S WENTWORTH AVE 11626 S WENTWORTH AVE 11818 S PERRY AVE 244 W 111TH PL 10856 S WENTWORTH AVE 122 W 109TH ST 109TH | Owned by City | RS-3 PMD 10 PMD 10 PMD 10 RS-3 RS-3 RS-3 RS-3 PMD 10 RS-3 RS-3 C1-1 RS-3 RS-3 C1-1 RS-3 RS-3 RS-3 C1-1 RS-3 RS-3 RS-3 RS-3 RS-3 RS-3 RS-3 RS-3 | 34 ROSELAND 34 WEST PULLMAN 34 WEST PULLMAN 34 WEST PULLMAN 36 ROSELAND 36 WEST PULLMAN 36 WEST PULLMAN 36 WEST PULLMAN 37 WEST PULLMAN 37 WEST PULLMAN 38 ROSELAND 39 WEST PULLMAN 39 WEST PULLMAN 30 WEST PULLMAN 30 WEST PULLMAN 30 WEST PULLMAN 31 WEST PULLMAN 32 WEST PULLMAN 33 WEST PULLMAN 34 WEST PULLMAN 34 WEST PULLMAN 34 WEST PULLMAN 36 WEST PULLMAN 37 WEST PULLMAN 38 WEST PULLMAN 39 WEST PULLMAN 30 WEST PULLMAN 30 WEST PULLMAN 31 WEST PULLMAN 32 WEST PULLMAN 33 WEST PULLMAN 34 WEST PULLMAN 35 WEST PULLMAN 36 ROSELAND 37 ROSELAND 38 ROSELAND 39 ROSELAND 31 ROSELAND 34 ROSELAND | Partially Verified Unverified - Verified - Verified - Unverified - | 7/14/2010 |
| 25-16-422-037-0000 25-29-209-035-0000 25-29-209-046-0000 25-29-209-007-0000 25-16-215-014-0000 25-28-102-017-0000 25-28-110-031-0000 25-29-210-008-0000 25-16-404-029-0000 25-19-222-006-0000 25-28-101-038-0000 25-21-400-035-0000 25-21-432-002-0000 25-21-432-002-0000 25-21-432-002-0000 25-21-432-002-0000 25-21-432-002-0000 25-21-432-003-0000 25-21-432-003-0000 25-21-432-003-0000 25-21-432-003-0000 25-21-431-032-0000 25-21-431-032-0000 25-21-431-032-0000 25-21-431-032-0000 25-21-431-032-0000 25-21-431-032-0000 25-21-431-032-0000 25-21-31-313-032-0000 25-21-31-313-032-0000 25-21-31-313-032-0000 25-21-31-303-00000 25-21-31-303-00000 25-21-31-303-000000 25-21-31-303-0000000 25-21-31-303-00000000000000000000000000000 | 10948 S STATE ST 854 W 122ND ST 12125 S GREEN ST 12123 S PEORIA ST 12123 S PEORIA ST 12123 S PEORIA ST 10545 S PERRY AVE 11935 S UNION AVE 12022 S LOWE AVE 846 W 120TH ST 12121 S GREEN ST 10730 S PERRY AVE 11924 S UNION AVE 755 W 118TH ST 344 W 116TH ST 10565 S WENTWORTH AVE 11804 S PEORIA ST 808 W 119TH ST 10229 S UNION AVE 216 W 107TH ST 10724 S EGGLESTON AVE 11626 S WENTWORTH AVE 11818 S PERRY AVE 244 W 111TH PL 10856 S WENTWORTH AVE 20 W 109TH ST 309 W 109TH ST 309 W 109TH ST 309 W 109TH ST 45 W 109TH PL 237 W 111TH PL 66 W 112TH ST 238 W 113TH PL 66 W 112TH ST 238 W 113TH ST 10717 S GLENROY AVE 121 W 103RD ST 140 W 103RD ST 140 W 103RD ST 140 W 103RD ST | Owned by City | RS-3 PMD 10 PMD 10 PMD 10 RS-3 RS-3 PMD 10 PMD 10 RS-3 RS-3 PMD 10 RS-3 RS-3 C1-1 RS-3 RS-3 C1-1 RS-2 RS-2 RS-2 RS-2 RS-3 B1-1 RS-3 RS-3 RS-3 RS-3 RS-3 RS-3 RS-3 RS-3 | 34 ROSELAND 34 WEST PULLMAN 34 WEST PULLMAN 34 WEST PULLMAN 34 ROSELAND 36 WEST PULLMAN 36 WEST PULLMAN 36 WEST PULLMAN 37 WEST PULLMAN 36 WEST PULLMAN 37 WEST PULLMAN 38 WEST PULLMAN 39 WEST PULLMAN 30 WEST PULLMAN 30 WEST PULLMAN 31 WEST PULLMAN 32 WEST PULLMAN 33 WEST PULLMAN 34 WEST PULLMAN 36 WEST PULLMAN 37 WEST PULLMAN 38 WEST PULLMAN 39 WEST PULLMAN 30 WEST PULLMAN 30 WEST PULLMAN 31 WEST PULLMAN 32 WEST PULLMAN 33 WEST PULLMAN 34 WEST PULLMAN 36 WEST PULLMAN 37 WEST PULLMAN 37 WEST PULLMAN 38 WEST PULLMAN 39 WEST PULLMAN 30 WEST PULLMAN 30 WEST PULLMAN 31 WEST PULLMAN 32 WEST PULLMAN 33 WEST PULLMAN 34 WEST PULLMAN 36 WEST PULLMAN 37 WEST PULLMAN 37 WEST PULLMAN 38 WEST PULLMAN 39 WEST PULLMAN 30 WEST PULLMAN 30 WEST PULLMAN 31 WEST PULLMAN 32 WEST PULLMAN 33 WEST PULLMAN 34 WEST PULLMAN 36 WEST PULLMAN 37 WEST PULLMAN 37 WEST PULLMAN 38 WEST PULLMAN 39 WEST PULLMAN 30 WEST PULLMAN 30 WEST PULLMAN 31 WEST PULLMAN 32 WEST PULLMAN 33 WEST PULLMAN 34 WEST PULLMAN 35 WEST PULLMAN 36 WEST PULLMAN 37 WEST PULLMAN 37 WEST PULLMAN 38 WEST PULLMAN 39 WEST PULLMAN 30 WEST PULLMAN 30 WEST PULLMAN 30 WEST PULLMAN 31 WEST PULLMAN 32 WEST PULLMAN 33 WEST PULLMAN 34 WEST PULLMAN 35 WEST PULLMAN 36 WEST PULLMAN 37 WEST PULLMAN 37 WEST PULLMAN 38 WEST PULLMAN 39 WEST PULLMAN 30 WEST PULLMAN 30 WEST PULLMAN 30 WEST PULLMAN 30 WEST PULLMAN 31 WEST PULLMAN 31 WEST PULLMAN 32 WEST PULLMAN 33 WEST PULLMAN 34 WEST PULLMAN 35 WEST PULLMAN 36 WEST PULLMAN 37 WEST PULLMAN 37 WEST PULLMAN 38 WEST PULLMAN 39 WEST PULLMAN 30 WEST PULLMAN 31 WEST PULLMAN 31 WEST PULLMAN 32 WEST PULLMAN 34 WEST PULLMAN 35 WEST PULLMAN 36 WEST PULLMAN 37 WEST PULLMAN 37 WEST PULLMAN 38 WEST PULLMAN 39 WEST PULLMAN 30 WEST PULLMAN 30 WEST PULLMAN 30 WEST PULLMAN 31 WES | Partially Verified Unverified - | 7/14/2010 |
| 25-16-422-037-0000 25-29-209-035-0000 25-29-209-046-0000 25-29-209-007-0000 25-16-215-014-0000 25-28-102-017-0000 25-28-110-031-0000 25-28-110-031-0000 25-29-210-008-0000 25-18-10-028-0000 25-18-10-028-0000 25-28-101-028-0000 25-28-101-028-0000 25-21-327-002-0000 25-21-327-002-0000 25-21-327-002-0000 25-21-401-028-0000 25-21-401-028-0000 25-21-4017-0000 25-21-4017-0000 25-21-421-017-0000 25-21-421-017-0000 25-21-421-017-0000 25-21-421-017-0000 25-21-421-017-0000 25-21-421-017-0000 25-21-421-017-0000 25-21-421-017-0000 25-21-421-017-0000 25-21-21-021-0000 25-16-415-017-0000 25-16-415-017-0000 25-16-415-017-0000 25-16-415-017-0000 25-16-415-017-0000 25-16-415-017-0000 25-16-415-017-0000 25-16-415-017-0000 25-16-415-017-0000 25-16-202-011-0000 25-16-202-011-0000 25-16-202-011-0000 25-16-202-011-0000 25-16-202-011-0000 25-16-202-011-0000 25-16-202-011-0000 | 10948 S STATE ST 854 W 122ND ST 12125 S GREEN ST 12125 S PEORIA ST 12125 S PEORIA ST 10545 S PERRY AVE 11935 S UNION AVE 12022 S LOWE AVE 846 W 120TH ST 12121 S GREEN ST 10730 S PERRY AVE 11312 S HOMEWOOD AVE 11924 S UNION AVE 755 W 118TH ST 344 W 116TH ST 10565 S WENTWORTH AVE 11804 S PEORIA ST 10229 S UNION AVE 216 W 107TH ST 10724 S EGGLESTON AVE 11626 S WENTWORTH AVE 152 W 119TH ST 1318 S PERRY AVE 244 W 111TH PL 10856 S WENTWORTH AVE 25 W 119TH ST 309 W 109TH ST | Owned by City | RS-3 PMD 10 PMD 10 PMD 10 RS-3 RS-3 RS-3 PMD 10 RS-3 RS-3 RS-3 C1-1 RS-3 RS-3 C1-1 RS-2 RS-3 RS-3 C1-1 RS-2 RS-3 RS-3 RS-3 RS-3 RS-3 RS-3 RS-3 RS-3 | 34 ROSELAND 34 WEST PULLMAN 34 WEST PULLMAN 34 WEST PULLMAN 34 ROSELAND 34 WEST PULLMAN 34 MOSELAND 34 MOSELAND 35 WEST PULLMAN 36 WEST PULLMAN 37 WEST PULLMAN 38 WEST PULLMAN 39 WEST PULLMAN 30 WEST PULLMAN 30 WEST PULLMAN 31 WEST PULLMAN 32 WEST PULLMAN 34 WEST PULLMAN 34 WEST PULLMAN 36 WEST PULLMAN 37 WEST PULLMAN 38 WEST PULLMAN 39 WEST PULLMAN 30 WEST PULLMAN 30 WEST PULLMAN 31 WEST PULLMAN 32 WEST PULLMAN 33 WEST PULLMAN 34 ROSELAND 35 ROSELAND 36 ROSELAND 37 ROSELAND 37 ROSELAND 38 ROSELAND 39 ROSELAND 39 ROSELAND 31 ROSELAND 31 ROSELAND 31 ROSELAND 32 ROSELAND 33 ROSELAND 34 ROSELAND 35 ROSELAND 36 ROSELAND 37 ROSELAND 37 ROSELAND 38 ROSELAND 39 ROSELAND 30 ROSELAND 31 ROSELAND 31 ROSELAND 32 ROSELAND 34 ROSELAND 34 ROSELAND 34 ROSELAND 34 ROSELAND 35 ROSELAND 36 ROSELAND 37 ROSELAND 37 ROSELAND 38 ROSELAND 38 ROSELAND 39 ROSELAND 30 ROSELAND 31 ROSELAND 31 ROSELAND 32 ROSELAND 34 ROSELAND 34 ROSELAND 35 ROSELAND 36 ROSELAND 36 ROSELAND 37 ROSELAND 37 ROSELAND 38 ROSELAND | Partially Verified Unverified - | 7/14/2010 |
| 25-16-422-037-0000 25-29-209-035-0000 25-29-209-046-0000 25-29-209-007-0000 25-16-215-014-0000 25-28-102-017-0000 25-28-110-031-0000 25-29-210-008-0000 25-16-404-029-0000 25-19-222-006-0000 25-28-101-038-0000 25-21-400-035-0000 25-21-432-002-0000 25-21-432-002-0000 25-21-432-002-0000 25-21-432-002-0000 25-21-432-002-0000 25-21-432-003-0000 25-21-432-003-0000 25-21-432-003-0000 25-21-432-003-0000 25-21-431-032-0000 25-21-431-032-0000 25-21-431-032-0000 25-21-431-032-0000 25-21-431-032-0000 25-21-431-032-0000 25-21-431-032-0000 25-21-31-313-032-0000 25-21-31-313-032-0000 25-21-31-313-032-0000 25-21-31-303-00000 25-21-31-303-00000 25-21-31-303-000000 25-21-31-303-0000000 25-21-31-303-00000000000000000000000000000 | 10948 S STATE ST 854 W 122ND ST 12125 S GREEN ST 12123 S PEORIA ST 12123 S PEORIA ST 12123 S PEORIA ST 10545 S PERRY AVE 11935 S UNION AVE 12022 S LOWE AVE 846 W 120TH ST 12121 S GREEN ST 10730 S PERRY AVE 11924 S UNION AVE 755 W 118TH ST 344 W 116TH ST 10565 S WENTWORTH AVE 11804 S PEORIA ST 808 W 119TH ST 10229 S UNION AVE 216 W 107TH ST 10724 S EGGLESTON AVE 11626 S WENTWORTH AVE 11818 S PERRY AVE 244 W 111TH PL 10856 S WENTWORTH AVE 20 W 109TH ST 309 W 109TH ST 309 W 109TH ST 309 W 109TH ST 45 W 109TH PL 237 W 111TH PL 66 W 112TH ST 238 W 113TH PL 66 W 112TH ST 238 W 113TH ST 10717 S GLENROY AVE 121 W 103RD ST 140 W 103RD ST 140 W 103RD ST 140 W 103RD ST | Owned by City - | RS-3 PMD 10 PMD 10 PMD 10 RS-3 RS-3 RS-3 RS-3 PMD 10 RS-3 RS-3 C1-1 RS-3 RS-3 C1-1 RS-3 RS-3 RS-3 RS-3 RS-3 RS-3 RS-3 RS-3 | 34 ROSELAND 34 WEST PULLMAN 34 WEST PULLMAN 34 WEST PULLMAN 34 ROSELAND 36 WEST PULLMAN 36 WEST PULLMAN 36 WEST PULLMAN 37 WEST PULLMAN 36 WEST PULLMAN 37 WEST PULLMAN 38 WEST PULLMAN 39 WEST PULLMAN 30 WEST PULLMAN 30 WEST PULLMAN 31 WEST PULLMAN 32 WEST PULLMAN 33 WEST PULLMAN 34 WEST PULLMAN 36 WEST PULLMAN 37 WEST PULLMAN 38 WEST PULLMAN 39 WEST PULLMAN 30 WEST PULLMAN 30 WEST PULLMAN 31 WEST PULLMAN 32 WEST PULLMAN 33 WEST PULLMAN 34 WEST PULLMAN 36 WEST PULLMAN 37 WEST PULLMAN 38 WEST PULLMAN 39 WEST PULLMAN 30 WEST PULLMAN 30 WEST PULLMAN 31 WEST PULLMAN 32 WEST PULLMAN 33 WEST PULLMAN 34 WEST PULLMAN 34 WEST PULLMAN 35 WEST PULLMAN 36 WEST PULLMAN 37 WEST PULLMAN 37 WEST PULLMAN 38 WEST PULLMAN 39 WEST PULLMAN 30 WEST PULLMAN 30 WEST PULLMAN 31 WEST PULLMAN 32 WEST PULLMAN 34 WEST PULLMAN 35 WEST PULLMAN 36 WEST PULLMAN 37 WEST PULLMAN 37 WEST PULLMAN 38 WEST PULLMAN 39 WEST PULLMAN 30 WEST PULLMAN 30 WEST PULLMAN 31 WEST PULLMAN 32 WEST PULLMAN 33 WEST PULLMAN 34 WEST PULLMAN 35 WEST PULLMAN 36 WEST PULLMAN 37 WEST PULLMAN 37 WEST PULLMAN 38 WEST PULLMAN 39 WEST PULLMAN 30 WEST PULLMAN 30 WEST PULLMAN 30 WEST PULLMAN 30 WEST PULLMAN 31 WEST PULLMAN 32 WEST PULLMAN 33 WEST PULLMAN 34 WEST PULLMAN 35 WEST PULLMAN 36 WEST PULLMAN 37 WEST PULLMAN 37 WEST PULLMAN 38 WEST PULLMAN 39 WEST PULLMAN 30 WEST PULLMAN 30 WEST PULLMAN 30 WEST PULLMAN 30 WEST PULLMAN 31 WEST PULLMAN 31 WEST PULLMAN 32 WEST PULLMAN 33 WEST PULLMAN 34 WEST PULLMAN 35 WEST PULLMAN 36 WEST PULLMAN 37 WEST PULLMAN 37 WEST PULLMAN 38 WEST PULLMAN 38 WEST PULLMAN 39 WEST PULLMAN 30 WEST PULLMAN 31 WEST PULLMAN 31 WEST PULLMAN 31 WEST PULLMAN 32 WEST PULLMAN 34 WEST PULLMAN 35 WEST PULLMAN 36 WEST PULLMAN 37 WEST PULLMAN 37 WEST PULLMAN 38 WEST PULLMAN 39 WEST PULLMAN 30 WEST PULLMAN 30 WEST PULLMAN 30 WEST PULLMAN 31 WEST PULLMAN 31 WEST PULLMAN 31 WEST PULLMAN 36 WEST PULLMAN 37 WEST PULLMAN 37 WES | Partially Verified Unverified - | 7/14/2010 |
| 25-16-422-037-0000 25-29-209-035-0000 25-29-209-046-0000 25-29-209-007-0000 25-16-215-014-0000 25-28-102-017-0000 25-28-110-031-0000 25-28-110-031-0000 25-29-210-008-0000 25-18-10-028-0000 25-18-10-028-0000 25-28-101-028-0000 25-28-101-028-0000 25-21-327-002-0000 25-21-327-002-0000 25-21-327-002-0000 25-21-421-017-0000 25-20-421-017-0000 25-20-421-031-0000 25-16-217-074-0000 25-16-217-074-0000 25-21-421-038-0000 25-21-421-038-0000 25-21-421-038-0000 25-21-421-038-0000 25-21-411-029-0000 25-21-411-029-0000 25-21-21-021-0000 25-16-415-017-0000 25-16-415-017-0000 25-16-415-017-0000 25-16-415-017-0000 25-16-415-017-0000 25-16-415-017-0000 25-16-415-017-0000 25-16-415-017-0000 25-16-415-017-0000 25-16-202-017-0000 25-16-202-017-0000 25-16-202-017-0000 25-16-202-017-0000 25-16-202-017-0000 25-16-202-017-0000 25-16-202-017-0000 25-16-202-017-0000 | 10948 S STATE ST 854 W 122ND ST 12125 S GREEN ST 12125 S PEORIA ST 12125 S PEORIA ST 10545 S PERRY AVE 11935 S UNION AVE 12022 S LOWE AVE 846 W 120TH ST 12121 S GREEN ST 10730 S PERRY AVE 11312 S HOMEWOOD AVE 11924 S UNION AVE 755 W 118TH ST 344 W 116TH ST 10565 S WENTWORTH AVE 11804 S PEORIA ST 10229 S UNION AVE 216 W 107TH ST 10724 S EGGLESTON AVE 11626 S WENTWORTH AVE 152 W 119TH ST 1318 S PERRY AVE 244 W 111TH PL 10856 S WENTWORTH AVE 25 W 119TH ST 309 W 109TH ST | Owned by City | RS-3 PMD 10 PMD 10 PMD 10 RS-3 RS-3 RS-3 PMD 10 RS-3 RS-3 RS-3 C1-1 RS-3 RS-3 C1-1 RS-2 RS-3 RS-3 C1-1 RS-2 RS-3 RS-3 RS-3 RS-3 RS-3 RS-3 RS-3 RS-3 | 34 ROSELAND 34 WEST PULLMAN 34 WEST PULLMAN 34 WEST PULLMAN 34 ROSELAND 34 WEST PULLMAN 34 MOSELAND 34 MOSELAND 35 WEST PULLMAN 36 WEST PULLMAN 37 WEST PULLMAN 38 WEST PULLMAN 39 WEST PULLMAN 30 WEST PULLMAN 30 WEST PULLMAN 31 WEST PULLMAN 32 WEST PULLMAN 34 WEST PULLMAN 34 WEST PULLMAN 36 WEST PULLMAN 37 WEST PULLMAN 38 WEST PULLMAN 39 WEST PULLMAN 30 WEST PULLMAN 30 WEST PULLMAN 31 WEST PULLMAN 32 WEST PULLMAN 33 WEST PULLMAN 34 ROSELAND 35 ROSELAND 36 ROSELAND 37 ROSELAND 37 ROSELAND 38 ROSELAND 39 ROSELAND 39 ROSELAND 31 ROSELAND 31 ROSELAND 31 ROSELAND 32 ROSELAND 33 ROSELAND 34 ROSELAND 35 ROSELAND 36 ROSELAND 37 ROSELAND 37 ROSELAND 38 ROSELAND 39 ROSELAND 30 ROSELAND 31 ROSELAND 31 ROSELAND 32 ROSELAND 34 ROSELAND 34 ROSELAND 34 ROSELAND 34 ROSELAND 35 ROSELAND 36 ROSELAND 37 ROSELAND 37 ROSELAND 38 ROSELAND 38 ROSELAND 39 ROSELAND 30 ROSELAND 31 ROSELAND 31 ROSELAND 32 ROSELAND 34 ROSELAND 34 ROSELAND 35 ROSELAND 36 ROSELAND 36 ROSELAND 37 ROSELAND 37 ROSELAND 38 ROSELAND | Partially Verified Unverified - | 7/14/2010 |
| 25-16-422-037-0000 25-29-209-045-0000 25-29-209-046-0000 25-29-209-047-0000 25-16-215-014-0000 25-28-102-017-0000 25-28-110-031-0000 25-29-210-008-0000 25-19-222-006-0000 25-19-222-006-0000 25-19-222-006-0000 25-21-327-002-0000 25-21-327-002-0000 25-21-327-002-0000 25-21-327-002-0000 25-21-327-002-0000 25-16-213-023-0000 25-16-213-023-0000 25-16-217-074-0000 25-16-217-074-0000 25-16-217-074-0000 25-16-412-040-0000 25-16-412-040-0000 25-16-412-040-0000 25-16-412-040-0000 25-16-412-040-0000 25-16-412-040-0000 25-16-412-040-0000 25-16-412-040-0000 25-16-210-038-0000 25-16-210-038-0000 25-16-210-038-0000 25-16-210-038-0000 25-16-210-038-0000 25-16-210-038-0000 25-16-210-038-0000 25-16-210-038-0000 25-16-210-038-0000 25-16-210-038-0000 25-16-210-040-0000 25-16-202-044-0000 25-16-202-044-00000 25-16-202-044-00000 25-16-202-044-00000 25-16-202-044-00000 25-16-202-044-00000 25-16-202-044-00000 25-16-202-044-00000 | 10948 S STATE ST 854 W 122ND ST 12126 S GREEN ST 12123 S PEORIA ST 10545 S PERRY AVE 11935 S UNION AVE 12022 S LOWE AVE 846 W 120TH ST 12121 S GREEN ST 10730 S PERRY AVE 11312 S HOMEWOOD AVE 11924 S UNION AVE 755 W 118TH ST 344 W 116TH ST 10565 S WENTWORTH AVE 11804 S PEORIA ST 808 W 119TH ST 10724 S EGGLESTON AVE 11625 S UNION AVE 11626 S WENTWORTH AVE 11626 S WENTWORTH AVE 11818 S PERRY AVE 244 W 111TH PL 10856 S WENTWORTH AVE 152 W 119TH ST 11818 S PERRY AVE 244 W 111TH PL 10856 S WENTWORTH AVE 152 W 109TH ST 309 W 109TH ST 309 W 109TH ST 109TH ST 110TH ST | Owned by City - | RS-3 PMD 10 PMD 10 PMD 10 RS-3 RS-3 RS-3 RS-3 PMD 10 RS-3 RS-3 C1-1 RS-3 RS-3 C1-1 RS-3 RS-3 RS-3 RS-3 RS-3 RS-3 RS-3 RS-3 | 34 ROSELAND 34 WEST PULLMAN 36 WEST PULLMAN 37 WEST PULLMAN 37 WEST PULLMAN 38 WEST PULLMAN 39 WEST PULLMAN 30 WEST PULLMAN 30 WEST PULLMAN 31 WEST PULLMAN 32 WEST PULLMAN 33 ROSELAND 34 ROSELAND 34 ROSELAND 35 ROSELAND 36 ROSELAND 37 ROSELAND 37 ROSELAND 38 ROSELAND 39 ROSELAND 31 ROSELAND 31 ROSELAND 32 ROSELAND 34 ROSELAND 34 ROSELAND 34 ROSELAND 35 ROSELAND 36 ROSELAND 37 ROSELAND 38 ROSELAND 39 ROSELAND 31 ROSELAND 31 ROSELAND 32 ROSELAND 34 ROSELAND 34 ROSELAND 35 ROSELAND 36 ROSELAND 37 ROSELAND 37 ROSELAND 38 ROSELAND 38 ROSELAND 39 ROSELAND 30 ROSELAND 30 ROSELAND 31 ROSELAND 31 ROSELAND 32 ROSELAND 33 ROSELAND 34 ROSELAND 34 ROSELAND 34 ROSELAND 35 ROSELAND 36 ROSELAND 36 ROSELAND 37 ROSELAND 38 ROSELAND | Partially Verified Unverified - | 7/14/2010 |
| 25-16-422-037-0000 25-29-209-035-0000 25-29-209-046-0000 25-29-209-007-0000 25-16-215-014-0000 25-28-102-017-0000 25-28-110-031-0000 25-29-210-008-0000 25-16-404-029-0000 25-16-404-029-0000 25-12-327-002-0000 25-21-327-002-0000 25-21-327-002-0000 25-21-327-002-0000 25-21-407-0000 25-21-407-0000 25-21-407-0000 25-21-407-0000 25-21-408-0000 25-21-408-0000 25-21-408-0000 25-21-411-029-0000 25-21-411-029-0000 25-21-426-038-0000 25-21-426-038-0000 25-21-411-029-0000 25-21-426-038-0000 25-21-426-038-0000 25-21-217-038-0000 25-21-217-038-0000 25-21-217-038-0000 25-21-217-038-0000 25-21-218-028-0000 25-21-218-028-0000 25-21-238-028-0000 25-21-238-028-0000 25-21-238-028-0000 25-21-238-028-0000 25-238-038-0000 25-238-038-0000 25-238-038-0000 25-238-038-0000 25-238-038-0000 25-238-038-0000 25-238-038-0000 25-238-038-0000 25-238-038-0000 25-238-038-0000 25-238-038-0000 25-238-038-0000 25-238-038-0000 25-238-038-0000 25-238-038-0000 25-238-038-0000 25-238-038-0000 25-238-038-0000 25-238-038-0000 25-238-038-0000 25-238-038-0000 25-238-038-0000 25-238-038-0000 25-238-038-0000 25-238-038-0000 25-238-038-0000 25-238-038-0000 25-238-038-0000 25-238-038-0000 25-238-038-0000 25-238-038-0000 25-238-038-0000 25-238-038-0000 25-238-038-0000 25-238-038-0000 25-238-038-0000 25-238-038-0000 25-238-038-0000 25-238-038-0000 25-238-038-0000 25-238-038-0000 25-238-038-0000 25-238-038-0000 25-238-038-0000 25-238-038-0000 25-238-038-0000 25-238-038-0000 25-238-038-0000 25-238-038-0000 25-238-038-0000 25-238-038-0000 25-238-038-0000 25-238-038-0000 25-238-038-0000 25-238-038-0000 25-238-038-0000 25-238-038-0000 | 10948 S STATE ST 854 W 122ND ST 12125 S GREEN ST 12123 S PEORIA ST 10545 S PERRY AVE 11935 S UNION AVE 12022 S LOWE AVE 846 W 120TH ST 12121 S GREEN ST 10730 S PERRY AVE 11312 S HOMEWOOD AVE 11312 S HOMEWOOD AVE 11312 S HOMEWOOD AVE 11314 S HOMEWOOD AVE 11324 S UNION AVE 755 W 118TH ST 344 W 116TH ST 10565 S WENTWORTH AVE 11804 S PEORIA ST 10229 S UNION AVE 216 W 107TH ST 10724 S EGGLESTON AVE 11626 S WENTWORTH AVE 152 W 119TH ST 11818 S PERRY AVE 244 W 111TH PL 10856 S WENTWORTH AVE 252 W 119TH ST 309 W 109TH ST 309 W 109TH ST 309 W 109TH ST 45 W 109TH PL 237 W 111TH PL 66 W 112TH ST 238 W 113TH ST 10717 S GLENROY AVE 121 W 103RD ST 140 W 103RD PL 1210 W 119TH ST 334 W 105TH ST 334 W 105TH ST 336 W 110TH PL | Owned by City | RS-3 PMD 10 PMD 10 PMD 10 RS-3 RS-3 RS-3 PMD 10 RS-3 RS-3 RS-3 C1-1 RS-3 RS-3 C1-1 RS-2 RS-3 RS-3 C1-1 RS-2 RS-3 RS-3 RS-3 RS-3 RS-3 RS-3 RS-3 RS-3 | 34 ROSELAND 34 WEST PULLMAN 34 WEST PULLMAN 34 WEST PULLMAN 34 ROSELAND 34 WEST PULLMAN 34 MEST PULLMAN 34 WEST PULLMAN 36 WEST PULLMAN 37 WEST PULLMAN 38 WEST PULLMAN 39 WEST PULLMAN 30 WEST PULLMAN 30 WEST PULLMAN 31 WEST PULLMAN 32 WEST PULLMAN 34 WEST PULLMAN 34 ROSELAND 35 ROSELAND 36 ROSELAND 37 ROSELAND 37 ROSELAND 38 ROSELAND 39 ROSELAND 39 ROSELAND 31 ROSELAND 31 ROSELAND 34 ROSELAND 34 ROSELAND 35 ROSELAND 36 ROSELAND 37 ROSELAND 37 ROSELAND 38 ROSELAND 39 ROSELAND 39 ROSELAND 30 ROSELAND 31 ROSELAND 31 ROSELAND 32 ROSELAND 34 ROSELAND 34 ROSELAND 35 ROSELAND 36 ROSELAND 36 ROSELAND 37 ROSELAND 38 ROSELAND 38 ROSELAND 38 ROSELAND 39 ROSELAND 30 ROSELAND 31 ROSELAND 31 ROSELAND | Partially Verified Unverified - | 7/14/2010 |
| 25-16-422-037-0000 25-29-209-045-0000 25-29-209-046-0000 25-29-209-007-0000 25-16-215-014-0000 25-28-102-017-0000 25-28-110-031-0000 25-29-200-016-0000 25-29-210-008-0000 25-19-222-006-0000 25-19-222-006-0000 25-21-327-002-0000 25-21-327-002-0000 25-21-327-002-0000 25-21-327-002-0000 25-20-421-017-0000 25-20-421-017-0000 25-16-213-023-0000 25-16-217-074-0000 25-16-217-074-0000 25-16-217-074-0000 25-16-412-040-0000 25-16-412-040-0000 25-16-412-040-0000 25-16-412-040-0000 25-16-412-040-0000 25-16-412-040-0000 25-16-412-040-0000 25-16-202-044-0000 25-16-202-044-0000 25-16-202-044-0000 25-16-202-044-0000 25-16-202-044-0000 25-16-202-044-0000 25-16-202-044-0000 25-16-202-044-0000 25-16-202-044-0000 25-16-202-044-0000 25-16-202-044-0000 25-16-202-044-0000 25-16-202-044-0000 25-16-202-044-0000 25-16-202-044-0000 25-16-202-044-0000 25-16-202-044-0000 25-16-202-044-0000 25-16-202-044-0000 25-16-202-044-0000 25-16-202-044-0000 25-16-202-044-0000 25-16-202-044-0000 25-16-202-044-0000 25-16-202-044-0000 25-16-202-044-0000 25-16-202-044-0000 25-16-202-044-0000 25-16-202-044-0000 25-16-202-044-0000 25-16-202-044-0000 25-16-202-044-0000 25-16-202-044-0000 25-16-202-044-0000 25-16-202-044-0000 25-16-202-044-0000 | 10948 S STATE ST 854 W 122ND ST 12126 S GREEN ST 12123 S PEORIA ST 10545 S PERRY AVE 11935 S UNION AVE 12022 S LOWE AVE 846 W 120TH ST 12712 S GREEN ST 10730 S PERRY AVE 11312 S HOMEWOOD AVE 11924 S UNION AVE 755 W 118TH ST 344 W 116TH ST 10565 S WENTWORTH AVE 11804 S PEORIA ST 808 W 119TH ST 10724 S EGGLESTON AVE 216 W 107TH ST 10724 S EGGLESTON AVE 11526 S WENTWORTH AVE 11818 S PERRY AVE 244 W 111TH PL 10856 S WENTWORTH AVE 122 W 119TH ST 11818 S PERRY AVE 244 W 111TH PL 10856 S WENTWORTH AVE 123 W 119TH ST 109TH ST 110TH SP 121 W 103RD ST 140 W 103RD PL 121 W 103RD ST 140 W 103RD PL 121 W 103RD ST 140 W 105TH ST 11008 S STATE ST 336 W 110TH PL 12139 S PEORIA ST | Owned by City | RS-3 PMD 10 PMD 10 PMD 10 RS-3 RS-3 RS-3 RS-3 PMD 10 RS-3 RS-3 C1-1 RS-3 RS-3 RS-3 RS-3 RS-3 RS-3 RS-3 RS-3 | 34 ROSELAND 34 WEST PULLMAN 34 WEST PULLMAN 34 WEST PULLMAN 36 ROSELAND 36 WEST PULLMAN 36 WEST PULLMAN 36 WEST PULLMAN 37 WEST PULLMAN 38 WEST PULLMAN 38 WEST PULLMAN 39 WEST PULLMAN 30 WEST PULLMAN 30 WEST PULLMAN 30 WEST PULLMAN 31 WEST PULLMAN 32 WEST PULLMAN 33 WEST PULLMAN 34 WEST PULLMAN 34 WEST PULLMAN 34 WEST PULLMAN 36 WEST PULLMAN 37 WEST PULLMAN 38 WEST PULLMAN 39 WEST PULLMAN 30 WEST PULLMAN 30 WEST PULLMAN 31 WEST PULLMAN 32 WEST PULLMAN 33 WEST PULLMAN 34 WEST PULLMAN 34 WEST PULLMAN 36 ROSELAND 37 ROSELAND 38 ROSELAND 39 ROSELAND 31 ROSELAND 34 ROSELAND 34 ROSELAND 34 ROSELAND 34 ROSELAND 35 ROSELAND 36 ROSELAND 37 ROSELAND 37 ROSELAND 38 ROSELAND 39 ROSELAND 30 ROSELAND 31 ROSELAND 31 ROSELAND 32 ROSELAND 33 ROSELAND 34 ROSELAND 34 ROSELAND 34 ROSELAND 35 ROSELAND 36 ROSELAND 37 ROSELAND 38 ROSELAND 38 ROSELAND 39 ROSELAND 30 ROSELAND 31 ROSELAND 31 ROSELAND 32 ROSELAND 34 ROSELAND 34 ROSELAND 34 ROSELAND 34 ROSELAND 34 ROSELAND 34 ROSELAND 36 ROSELAND 36 ROSELAND 37 ROSELAND 38 ROSELAND 38 ROSELAND 39 ROSELAND 30 ROSELAND 30 ROSELAND 31 ROSELAND 31 ROSELAND 32 ROSELAND 34 ROSELAND 34 ROSELAND 34 ROSELAND 34 ROSELAND 34 ROSELAND | Partially Verified Unverified - | 7/14/2010 |
| 25-16-422-037-0000 25-29-209-035-0000 25-29-209-046-0000 25-29-209-007-0000 25-16-215-014-0000 25-28-110-031-0000 25-28-110-031-0000 25-29-210-008-0000 25-19-212-006-0000 25-19-212-006-0000 25-28-101-038-0000 25-28-101-038-0000 25-21-327-002-0000 25-21-327-002-0000 25-21-327-002-0000 25-21-327-002-0000 25-21-327-002-0000 25-21-327-002-0000 25-21-327-002-0000 25-21-327-002-0000 25-21-327-002-0000 25-21-327-002-0000 25-21-327-002-0000 25-21-327-002-0000 25-21-411-029-0000 25-21-421-012-0000 25-21-421-012-0000 25-21-21-012-00000 25-21-21-012-00000 25-21-21-012-00000 25-21-21-012-00000 25-21-21-012-00000 25-21-21-012-00000 25-21-21-012-00000 25-21-21-012-00000 25-21-21-012-00000 25-21-21-012-00000 25-21-21-012-00000 25-21-21-012-00000 25-21-21-012-00000 25-21-21-012-00000 25-21-21-012-00000 25-21-21-012-00000 25-21-21-012-00000 25-21-21-012-00000 25-21-21-012-00000 25-21-21-012-00000 25-21-21-012-00000 25-21-21-012-00000 25-21-21-012-00000 25-21-21-012-00000 25-21-21-012-00000 25-21-21-012-00000 25-21-21-012-00000 25-21-012-012-00000 25-21-012-012-00000 25-21-012-012-00000 25-21-012-012-00000 25-21-012-012-00000 25-21-012-012-00000 25-21-012-012-00000 25-21-012-012-00000 25-21-012-012-00000 25-21-012-012-00000 25-21-012-012-00000 25-21-012-012-00000 25-21-012-012-00000 25-21-012-012-00000 | 10948 S STATE ST 854 W 122ND ST 12125 S GREEN ST 12123 S PEORIA ST 10545 S PERRY AVE 11935 S UNION AVE 12022 S LOWE AVE 846 W 120TH ST 12121 S GREEN ST 10730 S PERRY AVE 11924 S UNION AVE 11924 S UNION AVE 11924 S UNION AVE 11924 S UNION AVE 152 S UNION AVE 1530 S WENTWORTH AVE 11804 S PEORIA ST 10730 S WENTWORTH AVE 11804 S PEORIA ST 10724 S EGGLESTON AVE 11626 S WENTWORTH AVE 11526 S WENTWORTH AVE 11526 S WENTWORTH AVE 11526 S WENTWORTH AVE 11526 S WENTWORTH AVE 1152 W 119TH ST 11818 S PERRY AVE 244 W 111TH PL 10856 S WENTWORTH AVE 252 W 119TH ST 10856 S WENTWORTH AVE 244 W 111TH PL 10856 S WENTWORTH AVE 124 W 111TH PL 10856 S WENTWORTH AVE 125 W 119TH ST 1098 S OF STATE ST 1098 W 109TH ST 1098 W 109TH ST 1098 S OF STATE ST 1008 W 119TH ST 10717 S GLENROY AVE 121 W 103RD ST 140 W 103RD PL 1210 W 119TH ST 1334 W 105TH ST 11008 S STATE ST 1336 W 110TH PL 12139 S PEORIA ST | Owned by City | RS-3 PMD 10 PMD 10 PMD 10 RS-3 RS-3 RS-3 PMD 10 RS-3 RS-3 RS-3 RS-3 C1-1 RS-3 RS-3 RS-3 RS-3 RS-3 RS-3 RS-3 RS-3 | 34 ROSELAND 34 WEST PULLMAN 34 WEST PULLMAN 34 WEST PULLMAN 34 NEST PULLMAN 34 WEST PULLMAN 34 WEST PULLMAN 34 WEST PULLMAN 35 WEST PULLMAN 36 WEST PULLMAN 36 WEST PULLMAN 37 WEST PULLMAN 37 WEST PULLMAN 38 WEST PULLMAN 39 WEST PULLMAN 30 WEST PULLMAN 30 WEST PULLMAN 30 WEST PULLMAN 31 WEST PULLMAN 32 WEST PULLMAN 33 WEST PULLMAN 34 WEST PULLMAN 36 WEST PULLMAN 37 WEST PULLMAN 38 WEST PULLMAN 39 WEST PULLMAN 30 WEST PULLMAN 31 WEST PULLMAN 31 WEST PULLMAN 32 WEST PULLMAN 33 WEST PULLMAN 34 WEST PULLMAN 36 WEST PULLMAN 37 WEST PULLMAN 38 WEST PULLMAN 39 WEST PULLMAN 30 WEST PULLMAN 31 WEST PULLMAN 32 WEST PULLMAN 33 WEST PULLMAN 34 WEST PULLMAN 36 WEST PULLMAN 37 WEST PULLMAN 38 WEST PULLMAN 39 WEST PULLMAN 39 WEST PULLMAN 30 WEST PULLMAN 30 WEST PULLMAN 31 WEST PULLMAN 32 WEST PULLMAN 33 WEST PULLMAN 34 WEST PULLMAN 34 WEST PULLMAN 36 WEST PULLMAN 37 WEST PULLMAN 37 WEST PULLMAN 38 WEST PULLMAN 38 WEST PULLMAN 39 WEST PULLMAN 30 WEST PULLMAN 30 WEST PULLMAN 30 WEST PULLMAN 30 WEST PULLMAN 31 WEST PULLMAN 31 WEST PULLMAN 32 WEST PULLMAN 34 WEST PULLMAN 34 WEST PULLMAN 35 WEST PULLMAN 36 WEST PULLMAN 37 WEST PULLMAN 37 WEST PULLMAN 38 WEST PULLMAN 38 WEST PULLMAN 38 WEST PULLMAN | Partially Verified Unverified - | 7/14/2010 |
| 25-16-422-037-0000 25-29-209-035-0000 25-29-209-046-0000 25-29-209-007-0000 25-16-215-014-0000 25-28-110-031-0000 25-28-110-031-0000 25-29-210-008-0000 25-16-404-029-0000 25-18-110-028-0000 25-18-110-028-0000 25-21-327-002-0000 25-21-327-002-0000 25-21-327-002-0000 25-21-401-035-0000 25-21-401-035-0000 25-21-401-00000 25-21-401-00000 25-21-401-00000 25-21-401-00000 25-21-411-029-0000 25-21-411-029-0000 25-21-426-038-0000 25-21-426-038-0000 25-21-426-038-0000 25-21-426-038-0000 25-21-426-038-0000 25-21-210-028-0000 25-21-210-028-0000 25-21-210-028-0000 25-21-210-028-0000 25-21-210-028-0000 25-21-210-028-0000 25-21-238-248-0000 25-21-238-248-0000 25-21-238-248-0000 25-21-238-248-0000 25-21-238-248-0000 25-21-238-248-0000 25-21-238-248-0000 25-21-238-248-0000 25-16-220-048-0000 25-16-220-048-0000 25-16-220-048-0000 25-16-220-048-0000 25-16-220-048-0000 25-16-220-048-0000 25-16-220-048-0000 25-16-220-048-0000 25-16-220-048-0000 25-16-220-048-0000 25-16-220-048-0000 25-16-220-048-0000 25-16-220-048-0000 25-16-220-048-0000 25-16-220-048-0000 25-16-220-048-0000 25-16-220-048-0000 25-16-220-048-0000 25-16-220-048-0000 25-16-220-048-0000 25-16-220-048-0000 25-16-220-048-0000 25-16-220-048-0000 25-16-220-048-0000 25-16-220-048-0000 25-16-220-048-0000 25-16-220-048-0000 | 10948 S STATE ST 854 W 122ND ST 12125 S GREEN ST 12123 S PEORIA ST 10545 S PERRY AVE 11935 S UNION AVE 12022 S LOWE AVE 846 W 120TH ST 10730 S PERRY AVE 11312 S HOMEWOOD AVE 11312 S HOMEWOOD AVE 11312 S HOMEWOOD AVE 11314 S HOMEWOOD AVE 11324 S UNION AVE 755 W 118TH ST 344 W 116TH ST 10565 S WENTWORTH AVE 11804 S PEORIA ST 10229 S UNION AVE 216 W 107TH ST 10724 S EGGLESTON AVE 11626 S WENTWORTH AVE 152 W 119TH ST 11818 S PERRY AVE 244 W 111TH PL 10856 S WENTWORTH AVE 252 W 119TH ST 309 W 109TH ST 309 W 109TH ST 45 W 109TH PL 213 W 111TH PL 66 W 112TH ST 238 W 113TH ST 10717 S GLENROY AVE 121 W 103RD ST 140 W 103RD PL 121 W 103RD ST 140 W 103RD PL 121 W 119TH ST 1334 W 105TH ST 1336 W 110TH PL 12139 S PEORIA ST 12017 S IOWE AVE | Owned by City | RS-3 PMD 10 PMD 10 PMD 10 RS-3 RS-3 RS-3 PMD 10 RS-3 RS-3 RS-3 C1-1 RS-3 RS-3 C1-1 RS-2 RS-3 RS-3 C1-1 RS-2 RS-3 RS-3 RS-3 RS-3 RS-3 RS-3 RS-3 RS-3 | 34 ROSELAND 34 WEST PULLMAN 35 WEST PULLMAN 36 WEST PULLMAN 37 WEST PULLMAN 38 WEST PULLMAN 39 WEST PULLMAN 39 WEST PULLMAN 30 WEST PULLMAN 30 WEST PULLMAN 31 WEST PULLMAN 32 WEST PULLMAN 33 WEST PULLMAN 34 WEST PULLMAN 34 WEST PULLMAN 36 WEST PULLMAN 37 WEST PULLMAN 38 WEST PULLMAN 39 WEST PULLMAN 30 WEST PULLMAN 31 WEST PULLMAN 32 WEST PULLMAN 33 WEST PULLMAN 34 WEST PULLMAN 34 WEST PULLMAN 35 WEST PULLMAN 36 WEST PULLMAN 37 WEST PULLMAN 38 ROSELAND 39 WEST PULLMAN 39 WEST PULLMAN 30 WEST PULLMAN 31 WEST PULLMAN 32 WEST PULLMAN 33 WEST PULLMAN 34 WEST PULLMAN 35 WEST PULLMAN 36 WEST PULLMAN 37 WEST PULLMAN 38 WEST PULLMAN 39 WEST PULLMAN 39 WEST PULLMAN 30 WEST PULLMAN 31 WEST PULLMAN 32 WEST PULLMAN 33 WEST PULLMAN 34 WEST PULLMAN 34 WEST PULLMAN 35 WEST PULLMAN 36 WEST PULLMAN 36 WEST PULLMAN 37 WEST PULLMAN 38 WEST PULLMAN | Partially Verified Unverified - | 7/14/2010 |
| 25-16-422-037-0000 25-29-209-046-0000 25-29-209-046-0000 25-29-209-007-0000 25-16-215-014-0000 25-28-102-017-0000 25-28-110-031-0000 25-29-200-016-0000 25-29-210-008-0000 25-19-222-006-0000 25-19-222-006-0000 25-21-327-002-0000 25-21-327-002-0000 25-21-327-002-0000 25-21-327-002-0000 25-21-327-002-0000 25-16-213-023-0000 25-16-213-023-0000 25-16-217-074-0000 25-16-217-074-0000 25-16-217-074-0000 25-16-412-040-0000 25-16-412-040-0000 25-16-412-040-0000 25-16-412-040-0000 25-16-412-040-0000 25-16-412-040-0000 25-16-202-044-0000 25-16-202-044-0000 25-16-202-044-0000 25-16-202-044-0000 25-16-202-044-0000 25-16-202-044-0000 25-16-202-044-0000 25-16-202-044-0000 25-16-202-044-0000 25-16-202-044-0000 25-16-202-044-0000 25-16-202-044-0000 25-16-202-044-0000 25-16-202-044-0000 25-16-202-044-0000 25-16-202-044-0000 25-16-202-044-0000 25-16-202-044-0000 25-16-202-044-0000 25-16-202-044-0000 25-16-202-044-0000 25-16-202-044-0000 25-16-202-044-0000 25-16-202-044-0000 25-16-202-044-0000 25-16-202-044-0000 25-16-202-044-0000 25-16-202-044-0000 25-16-202-044-0000 25-16-202-044-0000 25-16-202-044-0000 25-16-202-044-0000 25-16-202-044-0000 25-16-202-044-0000 25-16-202-044-0000 25-16-202-044-0000 25-16-202-044-0000 | 10948 S STATE ST 854 W 122ND ST 12126 S GREEN ST 12123 S PEORIA ST 10545 S PERRY AVE 11935 S UNION AVE 12022 S LOWE AVE 846 W 120TH ST 12712 S GREEN ST 10730 S PERRY AVE 11312 S HOMEWOOD AVE 11924 S UNION AVE 755 W 118TH ST 344 W 116TH ST 10565 S WENTWORTH AVE 11804 S PEORIA ST 808 W 119TH ST 10724 S EGGLESTON AVE 216 W 107TH ST 10724 S EGGLESTON AVE 11526 S WENTWORTH AVE 11818 S PERRY AVE 244 W 111TH PL 10856 S WENTWORTH AVE 122 W 119TH ST 11818 S PERRY AVE 244 W 111TH PL 10856 S WENTWORTH AVE 122 W 109TH ST 309 W 109TH ST 309 W 109TH ST 109TH ST 10717 S GLENROY AVE 121 W 103RD ST 140 W 103RD PL 1210 W 119TH ST 11085 S STATE ST 336 W 110TH ST 11085 S STATE ST 336 W 110TH PL 12139 S PEORIA ST 12101 S PEORIA ST | Owned by City - | RS-3 PMD 10 PMD 10 PMD 10 RS-3 RS-3 RS-3 RS-3 PMD 10 PMD 10 RS-3 RS-3 RS-3 C1-1 RS-3 RS-3 RS-3 RS-3 RS-3 RS-3 RS-3 RS-3 | 34 ROSELAND 34 WEST PULLMAN 34 WEST PULLMAN 34 WEST PULLMAN 36 ROSELAND 36 WEST PULLMAN 36 WEST PULLMAN 37 WEST PULLMAN 38 WEST PULLMAN 39 WEST PULLMAN 30 WEST PULLMAN 30 WEST PULLMAN 31 WEST PULLMAN 32 WEST PULLMAN 33 WEST PULLMAN 34 WEST PULLMAN 36 WEST PULLMAN 37 WEST PULLMAN 38 WEST PULLMAN 39 WEST PULLMAN 30 WEST PULLMAN 30 WEST PULLMAN 31 WEST PULLMAN 32 WEST PULLMAN 33 WEST PULLMAN 34 WEST PULLMAN 34 WEST PULLMAN 36 ROSELAND 37 ROSELAND 38 ROSELAND 39 ROSELAND 31 ROSELAND 34 ROSELAND 34 ROSELAND 35 ROSELAND 36 ROSELAND 37 ROSELAND 38 ROSELAND 39 ROSELAND 31 ROSELAND 31 ROSELAND 32 ROSELAND 33 ROSELAND 34 ROSELAND 34 ROSELAND 35 ROSELAND 36 ROSELAND 37 ROSELAND 38 ROSELAND 39 ROSELAND 31 ROSELAND 31 ROSELAND 32 ROSELAND 33 ROSELAND 34 ROSELAND 34 ROSELAND 35 ROSELAND 36 ROSELAND 37 ROSELAND 38 ROSELAND 39 ROSELAND 30 WEST PULLMAN 30 WEST PULLMAN 31 WEST PULLMAN 31 WEST PULLMAN 32 WEST PULLMAN 34 WEST PULLMAN 34 WEST PULLMAN 35 ROSELAND | Partially Verified Unverified - | 7/14/2010 |
| 25-16-422-037-0000 25-29-209-035-0000 25-29-209-046-0000 25-29-209-007-0000 25-16-215-014-0000 25-28-102-017-0000 25-28-110-031-0000 25-29-210-008-0000 25-19-212-006-0000 25-19-212-006-0000 25-28-101-038-0000 25-28-101-038-0000 25-21-327-002-0000 25-21-327-002-0000 25-21-327-002-0000 25-21-327-002-0000 25-21-327-002-0000 25-21-327-002-0000 25-21-327-002-0000 25-21-327-002-0000 25-21-327-002-0000 25-21-327-002-0000 25-21-327-002-0000 25-21-411-029-0000 25-21-411-029-0000 25-21-426-038-0000 25-21-427-019-0000 25-21-428-038-0000 25-21-428-038-0000 25-21-2101-023-0000 25-21-2101-023-0000 25-21-2101-023-0000 25-21-2101-023-0000 25-21-2101-023-0000 25-21-2101-023-0000 25-21-2101-023-0000 25-21-2101-023-0000 25-21-2101-023-0000 25-21-2101-023-0000 25-21-2101-023-0000 25-21-2101-023-0000 25-21-2101-023-0000 25-21-2104-0000 25-21-2104-0000 25-21-2104-0000 25-21-2104-0000 25-21-2104-0000 25-21-2104-0000 25-21-2104-0000 25-21-2104-0000 25-21-2104-0000 25-21-2104-0000 25-21-2106-007-0000 25-21-2106-007-0000 25-21-1106-007-0000 25-21-116-007-0000 25-21-116-007-0000 | 10948 S STATE ST 854 W 122ND ST 12125 S GREEN ST 12123 S PEORIA ST 10545 S PERRY AVE 11935 S UNION AVE 12022 S LOWE AVE 846 W 120TH ST 12121 S GREEN ST 10730 S PERRY AVE 11924 S UNION AVE 11924 S UNION AVE 11924 S UNION AVE 755 W 118TH ST 344 W 116TH ST 10565 S WENTWORTH AVE 11804 S PEORIA ST 10229 S UNION AVE 216 W 107TH ST 10229 S UNION AVE 216 W 107TH ST 10236 S WENTWORTH AVE 11526 S WENTWORTH AVE 11520 S UNION AVE 214 W 119TH ST 11818 S PERRY AVE 244 W 111TH PL 10856 S WENTWORTH AVE 244 W 111TH PL 10856 S WENTWORTH AVE 237 W 111TH PL 237 W 112TH ST 238 W 113TH ST 10717 S GLENROY AVE 121 W 103RD ST 140 W 103RD PL 1210 W 119TH ST 334 W 105TH ST 334 W 105TH ST 336 W 110TH PL 12139 S PEORIA ST 12011 S PEORI | Owned by City | RS-3 PMD 10 PMD 10 PMD 10 RS-3 RS-3 RS-3 PMD 10 RS-3 RS-3 RS-3 RS-3 C1-1 RS-3 RS-3 RS-3 C1-1 RS-2 RS-2 RS-3 RS-3 RS-3 RS-3 RS-3 RS-3 RS-3 RS-3 | 34 ROSELAND 34 WEST PULLMAN 34 WEST PULLMAN 34 WEST PULLMAN 34 NEST PULLMAN 34 WEST PULLMAN 34 WEST PULLMAN 34 WEST PULLMAN 35 WEST PULLMAN 36 WEST PULLMAN 36 WEST PULLMAN 37 WEST PULLMAN 37 WEST PULLMAN 38 WEST PULLMAN 39 WEST PULLMAN 30 WEST PULLMAN 30 WEST PULLMAN 30 WEST PULLMAN 31 WEST PULLMAN 32 WEST PULLMAN 33 WEST PULLMAN 34 WEST PULLMAN 34 WEST PULLMAN 36 WEST PULLMAN 37 WEST PULLMAN 38 WEST PULLMAN 39 WEST PULLMAN 30 WEST PULLMAN 31 WEST PULLMAN 31 WEST PULLMAN 32 WEST PULLMAN 33 WEST PULLMAN 34 WEST PULLMAN 36 WEST PULLMAN 37 WEST PULLMAN 38 WEST PULLMAN 39 WEST PULLMAN 39 WEST PULLMAN 30 WEST PULLMAN 31 WEST PULLMAN 32 WEST PULLMAN 33 WEST PULLMAN 34 WEST PULLMAN 34 WEST PULLMAN 35 WEST PULLMAN 36 WEST PULLMAN 37 WEST PULLMAN 38 WEST PULLMAN 39 WEST PULLMAN 39 WEST PULLMAN 30 WEST PULLMAN 30 WEST PULLMAN 31 WEST PULLMAN 32 WEST PULLMAN 33 WEST PULLMAN 34 WEST PULLMAN 34 WEST PULLMAN 35 WEST PULLMAN 36 WEST PULLMAN 36 WEST PULLMAN 37 WEST PULLMAN 37 WEST PULLMAN 38 WEST PULLMAN 39 WEST PULLMAN 30 WEST PULLMAN 30 WEST PULLMAN 31 WEST PULLMAN 32 WEST PULLMAN 34 WEST PULLMAN 35 WEST PULLMAN 36 WEST PULLMAN 37 WEST PULLMAN 38 WEST PULLMAN 39 WEST PULLMAN 30 WEST PULLMAN 30 WEST PULLMAN 31 WEST PULLMAN 31 WEST PULLMAN 32 WEST PULLMAN 33 WEST PULLMAN 34 WEST PULLMAN 36 WEST PULLMAN 37 WEST PULLMAN 38 WEST PULLMAN 39 WEST PULLMAN 30 WEST PULLMAN 30 WEST PULLMAN 31 WEST PULLMAN 31 WEST PULLMAN 32 WEST PULLMAN 34 WEST PULLMAN 34 WEST PULLMAN 35 WEST PULLMAN 36 WEST PULLMAN 37 WEST PULLMAN 37 WEST PULLMAN 38 WEST PULLMAN 39 WEST PULLMAN 30 WEST PULLMAN 30 WEST PULLMAN 31 WEST PULLMAN 31 WEST PULLMAN 31 WEST PULLMAN 32 WEST PULLMAN 34 WEST PULLMAN | Partially Verified Unverified - | 7/14/2010 |
| 25-16-422-037-0000 25-29-209-045-0000 25-29-209-046-0000 25-29-209-007-0000 25-16-215-014-0000 25-28-110-031-0000 25-28-110-031-0000 25-29-210-008-0000 25-16-404-029-0000 25-16-404-029-0000 25-21-327-002-0000 25-21-327-002-0000 25-21-327-002-0000 25-21-327-002-0000 25-21-327-002-0000 25-21-327-002-0000 25-21-327-002-0000 25-21-327-002-0000 25-21-3023-0000 25-21-3023-0000 25-21-410-035-0000 25-21-410-030-0000 25-21-426-038-0000 25-21-426-038-0000 25-21-426-038-0000 25-21-426-038-0000 25-21-426-038-0000 25-21-217-028-0000 25-21-218-028-0000 25-21-218-028-0000 25-16-412-040-00000 25-16-412-040-00000 25-16-412-040-00000 25-16-202-044-00000 25-16-202-044-00000 25-16-202-044-00000 25-16-202-044-00000 25-16-202-044-00000 25-16-202-044-00000 25-16-202-044-00000 25-16-202-044-00000 25-16-202-044-00000 25-16-202-044-00000 25-16-202-044-00000 25-16-202-044-00000 25-16-202-044-00000 25-16-202-044-00000 25-16-202-044-00000 25-16-202-044-00000 25-16-202-044-00000 25-16-210-045-00000 25-16-210-045-00000 25-16-210-045-00000 25-16-210-045-00000 25-16-210-045-00000 25-16-210-045-00000 25-16-210-045-00000 25-16-210-045-00000 25-16-210-045-00000 25-16-210-045-00000 25-16-210-045-00000 25-16-210-045-00000 25-16-210-045-00000 25-16-210-045-00000 25-16-210-045-00000 25-16-210-045-00000 25-16-210-045-00000 25-16-210-045-00000 25-16-210-045-00000 25-16-210-045-00000 25-16-210-045-00000 25-16-210-045-00000 25-16-210-045-00000 25-16-210-045-00000 25-16-210-045-00000 25-16-210-045-00000 25-16-210-045-00000 25-16-210-045-00000 25-16-210-045-00000 25-16-210-045-00000 25-16-210-045-00000 25-16-210-045-00000 25-16-210-045-00000 25-16-210-045-00000 25-16-210-045-00000 25-16-210-045-00000 25-16-210-045-00000 25-16-210-045-00000 25-16-210-045-00000 25-16-210-045-00000 25-16-210-045-00000 25-16-220-045-00000 25-16-220-045-00000 25-16-220-045-00000 25-16-220000000000000000000000000000000000 | 10948 S STATE ST 854 W 122ND ST 12156 S GREEN ST 12123 S PEORIA ST 10545 S PERRY AVE 11935 S UNION AVE 12022 S LOWE AVE 846 W 120TH ST 10730 S PERRY AVE 11312 S HOMEWOOD AVE 11924 S UNION AVE 755 W 118TH ST 144 W 116TH ST 10565 S WENTWORTH AVE 11804 S PEORIA ST 1029 S UNION AVE 216 W 107TH ST 10724 S EGGLESTON AVE 11626 S WENTWORTH AVE 11818 S PERRY AVE 244 W 111TH PL 10856 S WENTWORTH AVE 152 W 119TH ST 1029 S UNION AVE 252 W 119TH ST 10724 S EGGLESTON AVE 1626 S WENTWORTH AVE 152 W 119TH ST 10818 S PERRY AVE 244 W 111TH PL 10856 S WENTWORTH AVE 20 W 109TH ST 309 W 109TH ST 309 W 109TH ST 10717 S GLENROY AVE 121 W 103RD PL 121 W 113TH ST 134 W 103TH ST 134 W 103TH ST 134 W 103TH ST 134 W 103TH ST 135 W 110TH PL 12139 S PEORIA ST 136 W 110TH PL 12139 S PEORIA ST 12017 S LOWE AVE 439 W 111TH ST 140 W 107TH PL 12139 S PEORIA ST 12017 S LOWE AVE 439 W 111TH ST 140 W 107TH PL 19961 S CHARLES ST | Owned by City | RS-3 PMD 10 PMD 10 PMD 10 RS-3 RS-3 RS-3 PMD 10 RS-3 RS-3 RS-3 C1-1 RS-3 RS-3 C1-1 RS-2 RS-2 RS-2 RS-2 RS-2 RS-3 B1-1 RS-3 RS-3 RS-3 RS-3 RS-3 RS-3 RS-3 RS-3 | 34 ROSELAND 34 WEST PULLMAN 35 WEST PULLMAN 36 WEST PULLMAN 37 WEST PULLMAN 37 WEST PULLMAN 38 WEST PULLMAN 39 WEST PULLMAN 30 WEST PULLMAN 30 WEST PULLMAN 31 WEST PULLMAN 32 WEST PULLMAN 33 WEST PULLMAN 34 WEST PULLMAN 34 WEST PULLMAN 36 WEST PULLMAN 37 WEST PULLMAN 38 WEST PULLMAN 39 WEST PULLMAN 30 WEST PULLMAN 31 WEST PULLMAN 32 WEST PULLMAN 33 WEST PULLMAN 34 WEST PULLMAN 34 WEST PULLMAN 35 WEST PULLMAN 36 WEST PULLMAN 37 WEST PULLMAN 38 ROSELAND 39 ROSELAND 30 ROSELAND 31 ROSELAND 32 ROSELAND 33 ROSELAND 34 ROSELAND 34 ROSELAND 35 ROSELAND 36 ROSELAND 37 WEST PULLMAN 37 WEST PULLMAN 38 ROSELAND 39 WEST PULLMAN 39 WEST PULLMAN 30 WEST PULLMAN 30 WEST PULLMAN 31 WEST PULLMAN 32 WEST PULLMAN 33 ROSELAND 34 WEST PULLMAN 34 WEST PULLMAN 35 ROSELAND 36 ROSELAND 37 WEST PULLMAN 38 ROSELAND 39 WEST PULLMAN 39 WEST PULLMAN 30 WEST PULLMAN 30 WEST PULLMAN 31 WEST PULLMAN 32 WEST PULLMAN 33 WEST PULLMAN 34 WEST PULLMAN 35 ROSELAND 36 ROSELAND 37 WEST PULLMAN 37 ROSELAND 38 ROSELAND 39 ROSELAND 30 ROSELAND 30 ROSELAND 31 ROSELAND 31 ROSELAND 32 ROSELAND 33 ROSELAND 34 ROSELAND 34 ROSELAND | Partially Verified Unverified - | 7/14/2010 |
| 25-16-422-037-0000 25-29-209-035-0000 25-29-209-046-0000 25-29-209-007-0000 25-16-215-014-0000 25-28-102-017-0000 25-28-110-031-0000 25-29-210-008-0000 25-19-212-006-0000 25-19-212-006-0000 25-28-101-038-0000 25-28-101-038-0000 25-21-327-002-0000 25-21-327-002-0000 25-21-327-002-0000 25-21-327-002-0000 25-21-327-002-0000 25-21-327-002-0000 25-21-327-002-0000 25-21-327-002-0000 25-21-327-002-0000 25-21-327-002-0000 25-21-327-002-0000 25-21-411-029-0000 25-21-411-029-0000 25-21-426-038-0000 25-21-427-019-0000 25-21-428-038-0000 25-21-428-038-0000 25-21-2101-023-0000 25-21-2101-023-0000 25-21-2101-023-0000 25-21-2101-023-0000 25-21-2101-023-0000 25-21-2101-023-0000 25-21-2101-023-0000 25-21-2101-023-0000 25-21-2101-023-0000 25-21-2101-023-0000 25-21-2101-023-0000 25-21-2101-023-0000 25-21-2101-023-0000 25-21-2104-0000 25-21-2104-0000 25-21-2104-0000 25-21-2104-0000 25-21-2104-0000 25-21-2104-0000 25-21-2104-0000 25-21-2104-0000 25-21-2104-0000 25-21-2104-0000 25-21-2106-007-0000 25-21-2106-007-0000 25-21-1106-007-0000 25-21-116-007-0000 25-21-116-007-0000 | 10948 S STATE ST 854 W 122ND ST 12125 S GREEN ST 12123 S PEORIA ST 10545 S PERRY AVE 11935 S UNION AVE 12022 S LOWE AVE 846 W 120TH ST 12121 S GREEN ST 10730 S PERRY AVE 11924 S UNION AVE 11924 S UNION AVE 11924 S UNION AVE 755 W 118TH ST 344 W 116TH ST 10565 S WENTWORTH AVE 11804 S PEORIA ST 10229 S UNION AVE 216 W 107TH ST 10229 S UNION AVE 216 W 107TH ST 10236 S WENTWORTH AVE 11526 S WENTWORTH AVE 11520 S UNION AVE 214 W 119TH ST 11818 S PERRY AVE 244 W 111TH PL 10856 S WENTWORTH AVE 244 W 111TH PL 10856 S WENTWORTH AVE 237 W 111TH PL 237 W 112TH ST 238 W 113TH ST 10717 S GLENROY AVE 121 W 103RD ST 140 W 103RD PL 1210 W 119TH ST 334 W 105TH ST 334 W 105TH ST 336 W 110TH PL 12139 S PEORIA ST 12011 S PEORI | Owned by City | RS-3 PMD 10 PMD 10 PMD 10 RS-3 RS-3 RS-3 PMD 10 RS-3 RS-3 RS-3 RS-3 C1-1 RS-3 RS-3 RS-3 C1-1 RS-2 RS-2 RS-3 RS-3 RS-3 RS-3 RS-3 RS-3 RS-3 RS-3 | 34 ROSELAND 34 WEST PULLMAN 34 WEST PULLMAN 34 WEST PULLMAN 34 NEST PULLMAN 34 WEST PULLMAN 34 WEST PULLMAN 34 WEST PULLMAN 35 WEST PULLMAN 36 WEST PULLMAN 36 WEST PULLMAN 37 WEST PULLMAN 37 WEST PULLMAN 38 WEST PULLMAN 39 WEST PULLMAN 30 WEST PULLMAN 30 WEST PULLMAN 30 WEST PULLMAN 31 WEST PULLMAN 32 WEST PULLMAN 33 WEST PULLMAN 34 WEST PULLMAN 34 WEST PULLMAN 36 WEST PULLMAN 37 WEST PULLMAN 38 WEST PULLMAN 39 WEST PULLMAN 30 WEST PULLMAN 31 WEST PULLMAN 31 WEST PULLMAN 32 WEST PULLMAN 33 WEST PULLMAN 34 WEST PULLMAN 36 WEST PULLMAN 37 WEST PULLMAN 38 WEST PULLMAN 39 WEST PULLMAN 39 WEST PULLMAN 30 WEST PULLMAN 31 WEST PULLMAN 32 WEST PULLMAN 33 WEST PULLMAN 34 WEST PULLMAN 34 WEST PULLMAN 35 WEST PULLMAN 36 WEST PULLMAN 37 WEST PULLMAN 38 WEST PULLMAN 39 WEST PULLMAN 39 WEST PULLMAN 30 WEST PULLMAN 30 WEST PULLMAN 31 WEST PULLMAN 32 WEST PULLMAN 33 WEST PULLMAN 34 WEST PULLMAN 34 WEST PULLMAN 35 WEST PULLMAN 36 WEST PULLMAN 36 WEST PULLMAN 37 WEST PULLMAN 37 WEST PULLMAN 38 WEST PULLMAN 39 WEST PULLMAN 30 WEST PULLMAN 30 WEST PULLMAN 31 WEST PULLMAN 32 WEST PULLMAN 34 WEST PULLMAN 35 WEST PULLMAN 36 WEST PULLMAN 37 WEST PULLMAN 38 WEST PULLMAN 39 WEST PULLMAN 30 WEST PULLMAN 30 WEST PULLMAN 31 WEST PULLMAN 31 WEST PULLMAN 32 WEST PULLMAN 33 WEST PULLMAN 34 WEST PULLMAN 36 WEST PULLMAN 37 WEST PULLMAN 38 WEST PULLMAN 39 WEST PULLMAN 30 WEST PULLMAN 30 WEST PULLMAN 31 WEST PULLMAN 31 WEST PULLMAN 32 WEST PULLMAN 34 WEST PULLMAN 34 WEST PULLMAN 35 WEST PULLMAN 36 WEST PULLMAN 37 WEST PULLMAN 37 WEST PULLMAN 38 WEST PULLMAN 39 WEST PULLMAN 30 WEST PULLMAN 30 WEST PULLMAN 31 WEST PULLMAN 31 WEST PULLMAN 31 WEST PULLMAN 32 WEST PULLMAN 34 WEST PULLMAN | Partially Verified Unverified - | 7/14/2010 |

| 25-19-204-006-0000 | 11118 S ASHLAND AVE | Owned by City - | RS-3 | 34 MORGAN PARK | Partially Verified | 10/29/1970 - |
|------------------------------------------|----------------------------------------------|------------------------------------|----------------|------------------------------------|--------------------------------------|--------------|
| 25-19-410-039-0000 | 11747 S VINCENNES AVE | Owned by City - | RS-2 | 34 MORGAN PARK | Verified | 8/8/2006 - |
| 25-28-101-016-0000 | 11927 S EMERALD AVE | Owned by City - Owned by City - | RS-3 | 34 WEST PULLMAN | Unverified - | - |
| 25-28-103-003-0000 25-28-103-006-0000 | 619 W 119TH ST 611 W 119TH ST | Owned by City - Owned by City - | B1-1 B1-1 | 34 WEST PULLMAN 34 WEST PULLMAN | Unverified - Unverified - | - |
| 25-28-103-043-0000 | 602 W 120TH ST | Owned by City - | RT-4 | 34 WEST PULLMAN | Unverified - | _ |
| 25-28-101-042-0000 | 11906 S UNION AVE | Owned by City - | C1-1 | 34 WEST PULLMAN | Unverified - | - |
| 25-28-105-004-0000 | 517 W 119TH ST | Owned by City - | B1-1 | 34 WEST PULLMAN | Unverified - | - |
| 25-28-107-029-0000 | 11958 S STEWART AVE | Owned by City - | RS-3 | 34 WEST PULLMAN | Unverified - | - |
| 25-28-110-003-0000 | 649 W 120TH ST | Owned by City - | RT-4 | 34 WEST PULLMAN | Unverified - | - |
| 25-29-201-001-0000 | 953 W 119TH ST | Owned by City - | PMD 10 | 34 WEST PULLMAN | Unverified - | = |
| 25-28-112-005-0000 | 12011 S WALLACE ST | Owned by City - | RS-3 | 34 WEST PULLMAN | Unverified - | = |
| 25-28-125-022-0000 | 12222 S UNION AVE | Owned by City - | RS-3 | 34 WEST PULLMAN | Unverified - | - |
| 25-28-304-015-0000 | 12327 S WALLACE ST | Owned by City - | RS-3 | 34 WEST PULLMAN | Unverified - | - |
| 25-16-213-022-0000 | 10561 S WENTWORTH AVE | Owned by City - | RS-3 | 34 ROSELAND | Unverified - | - |
| 25-21-402-009-0000 | 11517 S PRINCETON AVE | Owned by City - | RS-3 | 34 WEST PULLMAN | Unverified - | = |
| 25-21-404-055-0000 | 144 W 116TH ST | Owned by City - | RS-3 | 34 WEST PULLMAN | Unverified - | - |
| 25-21-407-027-0000 | 18 W 116TH ST | Owned by City - | RS-3 | 34 WEST PULLMAN | Unverified - | - |
| 25-16-217-019-0000 | 309 W 106TH PL | Owned by City - | RS-2 | 34 ROSELAND | Unverified - | - |
| 25-16-217-082-0000 | 10654 S WENTWORTH AVE | Owned by City - | B1-1 | 34 ROSELAND | Unverified - | - |
| 25-16-306-032-0000 25-21-107-026-0000 | 10744 S EGGLESTON AVE 11116 S STEWART AVE | Owned by City - | RS-2 RS-3 | 34 ROSELAND 34 ROSELAND | Unverified - Unverified - | = |
| 25-21-424-008-0000 | 11815 S PRINCETON AVE | Owned by City - Owned by City - | RS-3 | 34 WEST PULLMAN | Unverified - | _ |
| 25-21-201-003-0000 | 247 W 111TH ST | Owned by City - | RS-3 | 34 ROSELAND | Unverified - | = |
| 25-16-412-037-0000 | 10848 S WENTWORTH AVE | Owned by City - | RS-3 | 34 ROSELAND | Unverified - | = |
| 25-21-206-026-0000 | 104 W 112TH ST | Owned by City - | RS-3 | 34 ROSELAND | Unverified - | - |
| 25-21-217-024-0000 | 306 W 114TH ST | Owned by City - | RS-3 | 34 ROSELAND | Unverified - | - |
| 25-17-309-012-0000 | 10826 S BISHOP ST | Owned by City - | RS-3 | 34 MORGAN PARK | Unverified - | = |
| 25-16-128-023-0000 | 10632 S EGGLESTON AVE | Owned by City - | RS-2 | 34 ROSELAND | Unverified - | = |
| 25-16-202-051-0000 | 116 W 103RD PL | Owned by City - | RS-3 | 34 ROSELAND | Unverified - | - |
| 25-21-229-052-0000 | 67 W 114TH ST | Owned by City - | RS-3 | 34 ROSELAND | Unverified - | - |
| 25-16-206-019-0000 | 249 W 104TH ST | Owned by City - | RS-3 | 34 ROSELAND | Unverified - | - |
| 25-16-206-026-0000 | 229 W 104TH ST | Owned by City - | RS-3 | 34 ROSELAND | Unverified - | = |
| 25-16-206-056-0000 | 236 W 104TH PL | Owned by City - | RS-2 | 34 ROSELAND | Unverified - | - |
| 25-16-211-043-0000 | 306 W 106TH ST | Owned by City - | RS-2 | 34 ROSELAND | Verified | 1/25/1996 - |
| 25-16-329-009-0000 | 11037 S EGGLESTON AVE | Owned by City - | M1-1 | 34 ROSELAND | Unverified - | - |
| 25-29-209-044-0000 | 12150 S GREEN ST | Owned by City - | PMD 10 | 34 WEST PULLMAN 34 WEST PULLMAN | Unverified - | - |
| 25-29-209-004-0000 25-21-320-001-0000 | 12113 S PEORIA ST | Owned by City - | PMD 10 RS-2 | 34 WEST PULLMAN | Unverified - Verified | 4/1/2002 - |
| 25-28-113-003-0000 | 11741 S HALSTED ST 517 W 120TH ST | Owned by City - Owned by City - | RT-4 | 34 WEST PULLMAN | Verified | 4/23/2002 - |
| 25-29-209-033-0000 | 12144 S GREEN ST | Owned by City - | PMD 10 | 34 WEST PULLMAN | Unverified - | 4/23/2002 |
| 25-20-127-030-0000 | 1442 W 115TH ST | Owned by City - | RS-2 | 34 MORGAN PARK | Verified | 8/7/2002 - |
| 25-28-103-009-0000 | 601 W 119TH ST | Owned by City - | B1-1 | 34 WEST PULLMAN | Unverified - | |
| 25-29-106-023-0000 | 12155 S ASHLAND AVE | Owned by City - | RS-2 | 34 WEST PULLMAN | Unverified - | - |
| 25-28-109-011-0000 | 719 W 120TH ST | Owned by City - | RS-3 | 34 WEST PULLMAN | Unverified - | - |
| 25-28-110-032-0000 | 12026 S LOWE AVE | Owned by City - | RS-3 | 34 WEST PULLMAN | Unverified - | = |
| 25-29-201-021-0000 | 11953 S PEORIA ST | Owned by City - | PMD 10 | 34 WEST PULLMAN | Unverified - | = |
| 25-29-210-006-0000 | 12115 S GREEN ST | Owned by City - | PMD 10 | 34 WEST PULLMAN | Unverified - | - |
| 25-16-206-037-0000 | 328 W 104TH PL | Owned by City - | RS-2 | 34 ROSELAND | Verified | 4/1/2008 - |
| 25-21-405-026-0000 | 11567 S LA SALLE ST | Owned by City - | RS-3 | 34 WEST PULLMAN | Unverified - | = |
| 25-21-107-025-0000 | 11114 S STEWART AVE | Owned by City - | RS-3 | 34 ROSELAND | Unverified - | = |
| 25-16-411-025-0000 | 338 W 109TH ST | Owned by City - | RS-3 | 34 ROSELAND | Unverified - | - |
| 25-16-411-035-0000 | 312 W 109TH ST | Owned by City - | RS-3 | 34 ROSELAND | Unverified - | - |
| 25-16-412-039-0000 | 10854 S WENTWORTH AVE | Owned by City - | RS-3 | 34 ROSELAND | Unverified - | - |
| 25-16-417-008-0000 | 10925 S WENTWORTH AVE | Owned by City - | RS-3 | 34 ROSELAND | Unverified - | = |
| 25-16-417-019-0000 25-21-205-024-0000 | 105 W 109TH ST 254 W 112TH ST | Owned by City - Owned by City - | RS-3 RS-3 | 34 ROSELAND 34 ROSELAND | Unverified - Unverified - | - |
| 25-21-206-027-0000 | 100 W 112TH ST | Owned by City - | RS-3 | 34 ROSELAND | Unverified - | _ |
| 25-21-207-026-0000 | 48 W 112TH ST | Owned by City - | RS-3 | 34 ROSELAND | Unverified - | _ |
| 25-21-213-009-0000 | 229 W 112TH PL | Owned by City - | RS-3 | 34 ROSELAND | Unverified - | = |
| 25-21-228-028-0000 | 134 W 115TH ST | Owned by City - | RS-3 | 34 ROSELAND | Unverified - | - |
| 25-19-206-004-0000 | 1605 W PRYOR AVE | Owned by City - | RM-5 | 34 MORGAN PARK | Unverified - | = |
| 25-19-206-008-0000 | 1620 W MONTEREY AVE | Owned by City - | RT-4 | 34 MORGAN PARK | Unverified - | - |
| 25-16-423-011-0000 | 323 W 110TH ST | Owned by City - | RS-3 | 34 ROSELAND | Unverified - | - |
| 25-16-202-006-0000 | 139 W 103RD ST | Owned by City - | RS-3 | 34 ROSELAND | Unverified - | - |
| 25-20-416-039-0000 | 11744 S SANGAMON ST | Owned by City - | RS-3 | 34 WEST PULLMAN | Unverified - | = |
| 25-20-417-011-0000 | 11729 S SANGAMON ST | Owned by City - | RS-3 | 34 WEST PULLMAN | Unverified - | - |
| 25-17-330-029-0000 | 1240 W 110TH PL | Owned by City - | RS-3 | 34 MORGAN PARK | Unverified - | - |
| 25-16-427-007-0000 | 331 W 110TH PL | Owned by City - Owned by City - | RS-3 | 34 ROSELAND | Unverified - | = |
| 25-28-101-030-0000 | 11928 S UNION AVE | Owned by City - Owned by City - | RS-3 | 34 WEST PULLMAN | Unverified - Partially Verified - | - |
| 25-28-102-040-0000 25-28-103-005-0000 | 636 W 120TH ST 615 W 119TH ST | Owned by City - | RT-4 B1-1 | 34 WEST PULLMAN 34 WEST PULLMAN | Verified - | 1/10/2005 - |
| 25-16-423-020-0000 | 346 W 110TH PL | Owned by City - | RS-3 | 34 ROSELAND | Unverified - | 1/10/2003 |
| 25-19-406-015-0000 | 11608 S WATKINS AVE | Owned by City - | RS-2 | 34 MORGAN PARK | Verified | 10/24/2006 - |
| 25-28-113-025-0000 | 12002 S NORMAL AVE | Owned by City - | RS-3 | 34 WEST PULLMAN | Partially Verified | 11/5/1984 - |
| 25-29-209-017-0000 | 12102 S GREEN ST | Owned by City - | PMD 10 | 34 WEST PULLMAN | Unverified - | = |
| 25-28-103-004-0000 | 617 W 119TH ST | Owned by City - | B1-1 | 34 WEST PULLMAN | Unverified - | - |
| 25-28-103-027-0000 | 11914 S WALLACE ST | Owned by City - | RS-3 | 34 WEST PULLMAN | Unverified - | - |
| 25-28-102-001-0000 | 655 W 119TH ST | Owned by City - | B1-1 | 34 WEST PULLMAN | Unverified - | - |
| 25-28-109-019-0000 | 12032 S UNION AVE | Owned by City - | RS-3 | 34 WEST PULLMAN | Unverified - | = |
| 25-29-201-013-0000 | 915 W 119TH ST | Owned by City - | PMD 10 | 34 WEST PULLMAN | Unverified - | = |
| 25-29-201-017-0000 | 901 W 119TH ST | Owned by City - | PMD 10 | 34 WEST PULLMAN | Unverified - | - |
| 25-29-202-002-0000 | 844 W 120TH ST | Owned by City - | PMD 10 | 34 WEST PULLMAN | Unverified - | - |
| 25-21-327-001-0000 | 11807 S HALSTED ST 10610 S LAFAYETTE AVE | Owned by City - Owned by City - | C1-1 | 34 WEST PULLMAN | Unverified - | - |
| 25-16-215-053-0000 25-16-217-006-0000 | 339 W 106TH PL | Owned by City - Owned by City - | RS-3 RS-2 | 34 ROSELAND 34 ROSELAND | Unverified - Unverified - | - |
| 25-16-217-006-0000 | 341 W 106TH PL | Owned by City - | RS-2 | 34 ROSELAND 34 ROSELAND | Unverified - | - |
| 25-20-104-037-0000 | 1300 W 112TH ST | Owned by City - | RS-2 | 34 MORGAN PARK | Unverified - | |
| 25-21-123-002-0000 | 11305 S EGGLESTON AVE | Owned by City - | RS-2 | 34 ROSELAND | Unverified - | - |
| 25-16-417-003-0000 | 10909 S WENTWORTH AVE | Owned by City - | RS-3 | 34 ROSELAND | Unverified - | - |
| 25-21-226-028-0000 | 11438 S YALE AVE | Owned by City - | RS-3 | 34 ROSELAND | Unverified - | - |
| 25-16-104-015-0000 | 509 W 103RD ST | Owned by City - | B3-1 | 34 ROSELAND | Unverified - | - |
| 25-17-323-011-0000 | 1409 W 109TH PL | Owned by City - | RS-3 | 34 MORGAN PARK | Unverified - | - |
| 25-17-324-010-0000 | 1335 W 109TH PL | Owned by City - | RS-3 | 34 MORGAN PARK | Unverified - | - |
| 25-16-202-062-0000 | 44 W 103RD PL | Owned by City - | RS-3 | 34 ROSELAND | Unverified - | - |
| 25-21-229-007-0000 | 45 W 114TH ST | Owned by City - | RS-3 | 34 ROSELAND | Unverified - | - |
| 25-21-229-012-0000 | 27 W 114TH ST | Owned by City - | RS-3 | 34 ROSELAND | Unverified - | - |
| 25-21-229-050-0000 | 11432 S STATE ST | Owned by City - | RS-3 | 34 ROSELAND | Unverified - | = |
| 25-20-416-024-0000 25-16-205-014-0000 | 11706 S SANGAMON ST 56 W 104TH ST | Owned by City - Owned by City - | RS-3 RS-3 | 34 WEST PULLMAN 34 ROSELAND | Unverified - Unverified - | - |
| 25-16-205-014-0000 25-16-206-020-0000 | 247 W 104TH ST | Owned by City - | RS-3 | 34 ROSELAND 34 ROSELAND | Unverified - | - |
| 5000 | | | | | | |
| | | | | | | |

| 25-16-206-063-0000 | 214 W 104TH PL | Owned by City - | RS-2 | 34 ROSELAND | Unverified | |
|------------------------------------------|--------------------------------------------|------------------------------------|--------------|------------------------------------|----------------------------------|------------|
| 25-28-101-029-0000 | 11926 S UNION AVE | Owned by City - | RS-3 | 34 WEST PULLMAN | Unverified | - |
| 25-29-209-034-0000 | 856 W 122ND ST | Owned by City - Owned by City - | PMD 10 | 34 WEST PULLMAN | Unverified | - |
| 25-28-101-026-0000 25-21-404-005-0000 | 11914 S UNION AVE 145 W 115TH ST | Owned by City - Owned by City - | RS-3 RS-3 | 34 WEST PULLMAN 34 WEST PULLMAN | Unverified Verified | 3/3/2010 - |
| 25-16-423-019-0000 | 348 W 110TH PL | Owned by City - | RS-3 | 34 ROSELAND | Unverified | 3/3/2010 |
| 25-28-103-026-0000 | 614 W 120TH ST | Owned by City - | RT-4 | 34 WEST PULLMAN | Unverified | _ |
| 25-28-109-003-0000 | 721 W 120TH ST | Owned by City - | RS-3 | 34 WEST PULLMAN | Unverified | |
| 25-29-201-014-0000 | 909 W 119TH ST | Owned by City - | PMD 10 | 34 WEST PULLMAN | Unverified | |
| 25-29-210-003-0000 | 12109 S GREEN ST | Owned by City - | PMD 10 | 34 WEST PULLMAN | Unverified | |
| 25-32-201-001-0000 | 959 W 127TH ST | Owned by City - | RS-2 | 34 WEST PULLMAN | Unverified | |
| 25-28-119-042-0000 | 12103 S LOWE AVE | Owned by City - | RS-3 | 34 WEST PULLMAN | Unverified | - |
| 25-28-101-037-0000 | 11946 S UNION AVE | Owned by City - | RS-3 | 34 WEST PULLMAN | Unverified | - |
| 25-20-418-035-0000 25-16-218-009-0000 | 11700 S HALSTED ST 145 W 106TH PL | Owned by City - Owned by City - | B3-1 RS-3 | 34 WEST PULLMAN 34 ROSELAND | Unverified Unverified | |
| 25-16-400-033-0000 | 344 W 107TH PL | Owned by City - | RS-2 | 34 ROSELAND | Unverified | |
| 25-16-408-017-0000 | 252 W 108TH PL | Owned by City - | RS-3 | 34 ROSELAND | Unverified | _ |
| 25-21-422-021-0000 | 354 W 119TH ST | Owned by City - | B1-1 | 34 WEST PULLMAN | Unverified | |
| 25-16-412-001-0000 | 259 W 108TH PL | Owned by City - | RS-3 | 34 ROSELAND | Unverified | |
| 25-16-419-019-0000 | 334 W 110TH ST | Owned by City - | RS-3 | 34 ROSELAND | Unverified | - |
| 25-16-419-028-0000 | 308 W 110TH ST | Owned by City - | RS-3 | 34 ROSELAND | Unverified | |
| 25-21-208-025-0000 | 306 W 112TH PL | Owned by City - | RS-3 | 34 ROSELAND | Unverified | - |
| 25-21-218-003-0000 | 249 W 113TH ST | Owned by City - | RS-3 | 34 ROSELAND | Unverified | - |
| 25-17-307-005-0000 | 1245 W 107TH PL | Owned by City - | RS-3 | 34 MORGAN PARK | Unverified | - |
| 25-16-422-031-0000 | 10932 S STATE ST | Owned by City - | RS-3 RS-2 | 34 ROSELAND | Unverified | - |
| 25-16-107-033-0000 25-16-202-005-0000 | 446 W 104TH ST 143 W 103RD ST | Owned by City - Owned by City - | RS-3 | 34 ROSELAND 34 ROSELAND | Unverified Unverified | |
| 25-16-202-059-0000 | 54 W 103RD PL | Owned by City - | RS-3 | 34 ROSELAND | Unverified | |
| 25-21-230-017-0000 | 3 W 114TH PL | Owned by City - | RS-3 | 34 ROSELAND | Unverified | _ |
| 25-21-309-002-0000 | 423 W 115TH ST | Owned by City - | RS-3 | 34 WEST PULLMAN | Unverified | _ |
| 25-16-206-022-0000 | 241 W 104TH ST | Owned by City - | RS-3 | 34 ROSELAND | Unverified | |
| 25-29-109-026-0000 | 12114 S LOOMIS ST | Owned by City - | RT-4 | 34 WEST PULLMAN | Unverified | |
| 25-21-429-008-0000 | 11823 S LAFAYETTE AVE | Owned by City - | RS-3 | 34 WEST PULLMAN | Unverified | - |
| 25-28-104-025-0000 | 552 W 120TH ST | Owned by City - | RT-4 | 34 WEST PULLMAN | Partially Verified | |
| 25-28-109-009-0000 | 701 W 120TH ST | Owned by City - | RT-4 | 34 WEST PULLMAN | Unverified | |
| 25-21-417-005-0000 | 215 W 117TH ST | Owned by City - | RS-3 | 34 WEST PULLMAN | Unverified | |
| 25-28-303-030-0000 | 12342 S WALLACE ST | Owned by City - | RS-3 | 34 WEST PULLMAN | Unverified | - |
| 25-16-202-063-0000 | 46 W 103RD PL | Owned by City - | RS-3 | 34 ROSELAND | Partially Verified | - |
| 25-21-419-024-0000 25-28-101-017-0000 | 11732 S PERRY AVE 11929 S EMERALD AVE | Owned by City - Owned by City - | RS-3 RS-3 | 34 WEST PULLMAN 34 WEST PULLMAN | Unverified Unverified | - |
| 25-28-101-017-0000 | 12001 S WALLACE ST | Owned by City - | RT-4 | 34 WEST PULLMAN | Partially Verified | |
| 25-28-200-004-0000 | 349 W 119TH ST | Owned by City - | B1-1 | 34 WEST PULLMAN | Unverified | |
| 25-21-429-045-0000 | 11832 S STATE ST | Owned by City - | RS-3 | 34 WEST PULLMAN | Unverified | _ |
| 25-21-330-045-0000 | 658 W 119TH ST | Owned by City - | B1-1 | 34 WEST PULLMAN | Unverified | |
| 25-28-108-020-0000 | 12002 S EMERALD AVE | Owned by City - | RS-3 | 34 WEST PULLMAN | Partially Verified | |
| 25-29-109-020-0000 | 12100 S LOOMIS ST | Owned by City - | RT-4 | 34 WEST PULLMAN | Unverified | |
| 25-28-113-010-0000 | 12019 S PARNELL AVE | Owned by City - | RS-3 | 34 WEST PULLMAN | Unverified | |
| 25-17-412-046-0000 | 1111 W 110TH ST | Owned by City - | RS-3 | 34 MORGAN PARK | Partially Verified | - |
| 25-20-224-008-0000 | 11440 S CARPENTER ST | Owned by City - | RS-2 | 34 MORGAN PARK | Unverified | - |
| 25-20-412-008-0000 | 820 W 117TH ST | Owned by City - | RS-3 | 34 WEST PULLMAN | Unverified | - |
| 25-21-421-026-0000 25-20-418-005-0000 | 11757 S LAFAYETTE AVE 11711 S PEORIA ST | Owned by City - Owned by City - | RS-3 RS-3 | 34 WEST PULLMAN 34 WEST PULLMAN | Unverified Unverified | - |
| 25-16-424-001-0000 | 257 W 110TH ST | Owned by City - | RS-3 | 34 ROSELAND | Partially Verified | |
| 25-19-406-017-0000 | 11616 S WATKINS AVE | Owned by City - | RS-2 | 34 MORGAN PARK | Unverified | _ |
| 25-18-416-001-0000 | 11002 S ASHLAND AVE | Owned by City - | RS-3 | 34 MORGAN PARK | Unverified | _ |
| 25-09-324-036-0000 | 732 W 103RD ST | Owned by City - | RS-3 | 34 WASHINGTON HEIGHTS | Partially Verified | - |
| 25-19-224-038-0000 | 1930 W 115TH ST | Owned by City - | B1-1 | 34 MORGAN PARK | Unverified | |
| 25-29-109-025-0000 | 12112 S LOOMIS ST | Owned by City - | RT-4 | 34 WEST PULLMAN | Unverified | |
| 25-28-112-003-0000 | 549 W 120TH ST | Owned by City - | RT-4 | 34 WEST PULLMAN | Unverified | - |
| 25-17-313-024-0000 | 1348 W 109TH ST | Owned by City - | RS-3 | 34 MORGAN PARK | Unverified | |
| 25-28-101-025-0000 | 11953 S EMERALD AVE | Owned by City - | RT-4 | 34 WEST PULLMAN | Partially Verified | - |
| 25-29-109-029-0000 25-16-204-028-0000 | 12122 S LOOMIS ST 122 W 104TH ST | Owned by City - Owned by City - | RT-4 B2-2 | 34 WEST PULLMAN 34 ROSELAND | Unverified Unverified | - |
| 25-29-210-010-0000 | 12125 S GREEN ST | Owned by City - | PMD 10 | 34 WEST PULLMAN | Unverified | |
| 25-21-329-041-0000 | 710 W 119TH ST | Owned by City - | B1-1 | 34 WEST PULLMAN | Unverified | _ |
| 25-16-419-027-0000 | 310 W 110TH ST | Owned by City - | RS-3 | 34 ROSELAND | Partially Verified | |
| 25-28-106-026-0000 | 11918 S EGGLESTON AVE | Owned by City - | RS-3 | 34 WEST PULLMAN | Unverified | |
| 25-17-318-007-0000 | 1425 W 109TH ST | Owned by City - | RS-3 | 34 MORGAN PARK | Unverified | |
| 25-16-204-017-0000 | 119 W 103RD PL | Owned by City - | RS-3 | 34 ROSELAND | Partially Verified | |
| 25-28-104-007-0000 | 537 W 119TH ST | Owned by City - | B1-1 | 34 WEST PULLMAN | Unverified | |
| 25-16-210-063-0000 | 238 W 105TH PL | Owned by City - | RS-2 | 34 ROSELAND | Partially Verified | |
| 25-16-428-014-0000 25-21-405-007-0000 | 213 W 110TH PL 107 W 115TH ST | Owned by City - Owned by City - | RS-3 RS-3 | 34 ROSELAND 34 WEST PULLMAN | Partially Verified Unverified | - |
| 25-20-418-034-0000 | 823 W 117TH ST | Owned by City - | RS-3 | 34 WEST PULLMAN | Partially Verified | |
| 25-17-222-028-0000 | 10510 S HALSTED ST | Owned by City - | R3-3 B3-1 | 34 WASHINGTON HEIGHTS | Unverified | |
| 25-29-210-005-0000 | 12113 S GREEN ST | Owned by City - | PMD 10 | 34 WEST PULLMAN | Unverified | _ |
| 25-29-109-027-0000 | 12118 S LOOMIS ST | Owned by City - | RT-4 | 34 WEST PULLMAN | Unverified | - |
| 25-29-109-023-0000 | 12108 S LOOMIS ST | Owned by City - | RT-4 | 34 WEST PULLMAN | Unverified | - |
| 25-17-318-005-0000 | 1429 W 109TH ST | Owned by City - | RS-3 | 34 MORGAN PARK | Unverified | |
| 25-19-224-037-0000 | 1938 W 115TH ST | Owned by City - | RS-3 | 34 MORGAN PARK | Unverified | |
| 25-21-405-027-0000 | 11571 S LA SALLE ST | Owned by City - | RS-3 | 34 WEST PULLMAN | Unverified | |
| 25-21-427-014-0000 | 11835 S LA SALLE ST | Owned by City - | RS-3 | 34 WEST PULLMAN | Unverified | |
| 25-19-227-025-0000 | 11452 S DAVOL ST | Owned by City - | RS-2 | 34 MORGAN PARK | Unverified | - |
| 25-28-109-001-0000 25-21-429-041-0000 | 725 W 120TH ST 11825 S LAFAYETTE AVE | Owned by City - Owned by City - | RS-3 RS-3 | 34 WEST PULLMAN 34 WEST PULLMAN | Partially Verified Unverified | - |
| 25-21-332-021-0000 | 11816 S PARNELL AVE | Owned by City - | RS-2 | 34 WEST PULLMAN | Unverified | |
| 25-28-200-003-0000 | 353 W 119TH ST | Owned by City - | B1-1 | 34 WEST PULLMAN | Unverified | _ |
| 25-28-125-018-0000 | 12212 S UNION AVE | Owned by City - | RS-3 | 34 WEST PULLMAN | Unverified | - |
| 25-21-403-022-0000 | 11541 S YALE AVE | Owned by City - | RS-3 | 34 WEST PULLMAN | Unverified | - |
| 25-17-330-046-0000 | 1222 W 110TH PL | Owned by City - | RS-3 | 34 MORGAN PARK | Unverified | |
| 25-21-402-008-0000 | 11515 S PRINCETON AVE | Owned by City - | RS-3 | 34 WEST PULLMAN | Unverified | - |
| 25-21-300-026-0000 | 720 W 116TH ST | Owned by City - | RS-2 | 34 WEST PULLMAN | Partially Verified | - |
| 25-20-219-006-0000 | 11357 S MAY ST | Owned by City - | RS-2 | 34 MORGAN PARK | Partially Verified | - |
| 25-21-405-008-0000 25-21-424-025-0000 | 103 W 115TH ST 11836 S YALE AVE | Owned by City - | RS-3 RS-3 | 34 WEST PULLMAN 34 WEST PULLMAN | Unverified Unverified | - |
| 25-21-410-006-0000 | 11615 S PRINCETON AVE | Owned by City - Owned by City - | RS-3 | 34 WEST PULLMAN | Unverified | - |
| 25-28-200-001-0000 | 359 W 119TH ST | Owned by City - | B1-1 | 34 WEST PULLMAN | Unverified | |
| 25-28-107-039-0000 | 419 W 119TH ST | Owned by City - | B1-1 | 34 WEST PULLMAN | Unverified | - |
| 25-19-225-022-0000 | 11479 S CHURCH ST | Owned by City - | RS-2 | 34 MORGAN PARK | Unverified | - |
| 25-21-426-022-0000 | 11838 S LA SALLE ST | Owned by City - | RS-3 | 34 WEST PULLMAN | Unverified | - |
| 25-20-209-031-0000 | 1022 W 112TH PL | Owned by City - | RS-2 | 34 MORGAN PARK | Partially Verified | - |
| | | | | | | |

| 25-21-308-023-0000 | 444 W 116TH ST | Owned by City - | RS-2 | 34 WEST PULLMAN | Unverified | _ | _ |
|------------------------------------------|------------------------------------|---------------------------------|--------------|------------------------------------|----------------------------------|---|---|
| 25-29-210-011-0000 | 12129 S GREEN ST | Owned by City - | PMD 10 | 34 WEST PULLMAN | Unverified | - | - |
| 25-28-118-013-0000 | 12139 S UNION AVE | Owned by City - | RS-3 | 34 WEST PULLMAN | Unverified | - | - |
| 25-28-113-007-0000 | 12009 S PARNELL AVE | Owned by City - | RS-3 | 34 WEST PULLMAN | Unverified | - | _ |
| 25-18-416-006-0000 | 11028 S ASHLAND AVE | Owned by City - | RS-3 | 34 MORGAN PARK | Unverified | - | - |
| 25-21-404-015-0000 | 11531 S WENTWORTH AVE | Owned by City - | RS-3 | 34 WEST PULLMAN | Unverified | - | - |
| 25-19-227-006-0000 | 11419 S WATKINS AVE | Owned by City - | RS-2 | 34 MORGAN PARK | Unverified | - | - |
| 25-21-106-035-0000 | 11154 S EGGLESTON AVE | Owned by City - | RS-2 | 34 ROSELAND | Partially Verified | - | - |
| 25-20-102-019-0000 | 11123 S BISHOP ST | Owned by City - | RS-2 | 34 MORGAN PARK | Unverified | - | - |
| 25-21-425-038-0000 | 224 W 119TH ST | Owned by City - | B1-1 | 34 WEST PULLMAN | Unverified | - | - |
| 25-28-100-020-0000 | 12000 S EMERALD AVE | Owned by City - | RS-3 | 34 WEST PULLMAN | Partially Verified | _ | _ |
| 25-16-214-023-0000 | 10561 S LA SALLE ST | Owned by City - | RS-3 | 34 ROSELAND | Partially Verified | - | - |
| 25-16-105-001-0000 | 455 W 103RD ST | Owned by City - | RS-3 | 34 ROSELAND | Unverified | - | - |
| 25-17-414-016-0000 | 1158 W 110TH PL | Owned by City - | RS-3 | 34 MORGAN PARK | Partially Verified | _ | _ |
| 25-21-428-006-0000 | 11829 S PERRY AVE | Owned by City - | RS-3 | 34 WEST PULLMAN | Unverified | _ | _ |
| 25-21-411-022-0000 | 11606 S WENTWORTH AVE | Owned by City - | RS-3 | 34 WEST PULLMAN | Partially Verified | _ | _ |
| 25-20-412-007-0000 | 826 W 117TH ST | Owned by City - | RS-3 | 34 WEST PULLMAN | Unverified | - | _ |
| 25-28-113-001-0000 | 525 W 120TH ST | Owned by City - | RT-4 | 34 WEST PULLMAN | Partially Verified | - | _ |
| 25-28-122-029-0000 | 12146 S EGGLESTON AVE | Owned by City - | RS-2 | 34 WEST PULLMAN | Unverified | - | _ |
| 25-17-322-029-0000 | 1534 W 110TH ST | Owned by City - | RS-3 | 34 MORGAN PARK | Unverified | - | _ |
| 25-21-323-031-0000 | 11701 S WALLACE ST | Owned by City - | RS-2 | 34 WEST PULLMAN | Partially Verified | - | _ |
| 25-21-230-007-0000 | 37 W 114TH PL | Owned by City - | RS-3 | 34 ROSELAND | Unverified | _ | _ |
| 25-29-213-081-0000 | 12254 S CARPENTER ST | Owned by City - | RS-2 | 34 WEST PULLMAN | Unverified | _ | _ |
| 25-19-225-021-0000 | 11475 S CHURCH ST | Owned by City - | RS-2 | 34 MORGAN PARK | Partially Verified | - | - |
| 25-20-216-028-0000 | 11312 S MORGAN ST | Owned by City - | RS-2 | 34 MORGAN PARK | Unverified | - | - |
| 25-17-333-007-0000 | 1343 W 110TH PL | Owned by City - | RS-3 | 34 MORGAN PARK | Partially Verified | _ | _ |
| 25-19-202-012-0000 | 11115 S VINCENNES AVE | Owned by City - | B3-1 | 34 MORGAN PARK | Partially Verified | _ | _ |
| 25-20-102-010-0000 | 1413 W 111TH ST | Owned by City - | B3-1 | 34 MORGAN PARK | Unverified | _ | _ |
| 25-16-216-058-0000 | 10622 S STATE ST | Owned by City - | RS-3 | 34 ROSELAND | Partially Verified | _ | _ |
| 25-28-116-008-0000 | 12119 S HALSTED ST | Owned by City - | C1-1 | 34 WEST PULLMAN | Unverified | _ | _ |
| 25-16-202-020-0000 | 61 W 103RD ST | Owned by City - | B3-1 | 34 ROSELAND | Unverified | - | - |
| 25-21-213-013-0000 | 219 W 112TH PL | Owned by City - | RS-3 | 34 ROSELAND | Unverified | - | - |
| 25-28-105-007-0000 | 507 W 119TH ST | Owned by City - | B1-1 | 34 WEST PULLMAN | Unverified | - | - |
| 25-28-107-015-0000 | 11929 S EGGLESTON AVE | Owned by City - | RS-3 | 34 WEST PULLMAN | Unverified | - | - |
| 25-20-419-011-0000 | 11829 S RACINE AVE | Owned by City - | PMD 10 | 34 WEST PULLMAN | Unverified | - | - |
| 25-16-214-014-0000 | 10543 S LA SALLE ST | Owned by City - | RS-3 | 34 ROSELAND | Partially Verified | _ | _ |
| 25-17-324-012-0000 | 1331 W 109TH PL | Owned by City - | RS-3 | 34 MORGAN PARK | Partially Verified | - | - |
| 25-19-223-001-0000 | 11305 S HOMEWOOD AVE | Owned by City - | RS-2 | 34 MORGAN PARK | Unverified | - | - |
| 25-19-414-020-0000 | 11804 S WATKINS AVE | Owned by City - | RS-2 | 34 MORGAN PARK | Unverified | - | - |
| 25-20-216-027-0000 | 11310 S MORGAN ST | Owned by City - | RS-2 | 34 MORGAN PARK | Unverified | - | - |
| 25-16-210-062-0000 | 240 W 105TH PL | Owned by City - | RS-2 | 34 ROSELAND | Partially Verified | - | - |
| 25-28-127-034-0000 | 12248 S WALLACE ST | Owned by City - | RS-3 | 34 WEST PULLMAN | Unverified | - | - |
| 25-21-412-010-0000 | 156 W 117TH ST | Owned by City - | RS-3 | 34 WEST PULLMAN | Unverified | - | - |
| 25-21-329-040-0000 | 714 W 119TH ST | Owned by City - | B1-1 | 34 WEST PULLMAN | Unverified | - | - |
| 25-08-310-006-0000 | 10156 S ELIZABETH ST | Owned by City - | RS-2 | 34 WASHINGTON HEIGHTS | Partially Verified | - | - |
| 25-20-218-005-0000 | 11349 S RACINE AVE | Owned by City - | RS-2 | 34 MORGAN PARK | Unverified | - | - |
| 25-28-116-012-0000 | 12129 S HALSTED ST | Owned by City - | C1-1 | 34 WEST PULLMAN | Unverified | - | - |
| 25-17-319-039-0000 | 1320 W 109TH PL | Owned by City - | RS-3 | 34 MORGAN PARK | Unverified | - | - |
| 25-21-403-035-0000 | 11528 S WENTWORTH AVE | Owned by City - | RS-3 | 34 WEST PULLMAN | Unverified | - | - |
| 25-29-207-005-0000 | 12100 S PEORIA ST | Owned by City - | PMD 10 | 34 WEST PULLMAN | Unverified | - | - |
| 25-21-201-013-0000 | 219 W 111TH ST | Owned by City - | B3-1 | 34 ROSELAND | Unverified | - | - |
| 25-28-103-041-0000 | 608 W 120TH ST | Owned by City - | RT-4 | 34 WEST PULLMAN | Partially Verified | - | - |
| 25-17-330-009-0000 | 1235 W 110TH ST | Owned by City - | RS-3 | 34 MORGAN PARK | Unverified | - | - |
| 25-21-414-014-0000 | 11739 S STEWART AVE | Owned by City - | RS-3 | 34 WEST PULLMAN | Unverified | - | - |
| 25-28-106-014-0000 | 11931 S NORMAL AVE | Owned by City - | RS-3 | 34 WEST PULLMAN | Unverified | - | - |
| 25-29-210-007-0000 | 12119 S GREEN ST | Owned by City - | PMD 10 | 34 WEST PULLMAN | Unverified | - | - |
| 25-28-103-022-0000 | 11947 S LOWE AVE | Owned by City - | RS-3 | 34 WEST PULLMAN | Partially Verified | - | - |
| 25-28-102-009-0000 | 11915 S UNION AVE | Owned by City - | RS-3 | 34 WEST PULLMAN | Unverified | - | - |
| 25-28-108-025-0000 | 12018 S EMERALD AVE | Owned by City - | RS-3 | 34 WEST PULLMAN | Unverified | - | - |
| 25-21-323-004-0000 | 547 W 117TH ST | Owned by City - | RS-2 | 34 WEST PULLMAN | Unverified | - | - |
| 25-17-333-001-0000 | 1357 W 110TH PL | Owned by City - | RS-3 | 34 MORGAN PARK | Partially Verified | - | - |
| 25-28-113-012-0000 | 12027 S PARNELL AVE | Owned by City - | RS-3 | 34 WEST PULLMAN | Unverified | - | - |
| 25-21-330-044-0000 | 636 W 119TH ST | Owned by City - | B1-1 | 34 WEST PULLMAN | Partially Verified | - | - |
| 25-29-210-009-0000 | 12123 S GREEN ST | Owned by City - | PMD 10 | 34 WEST PULLMAN | Unverified | - | - |
| 25-21-426-017-0000 | 11820 S LA SALLE ST | Owned by City - | RS-3 | 34 WEST PULLMAN | Unverified | - | - |
| 25-17-331-025-0000 | 1456 W 111TH ST | Owned by City - | RT-4 | 34 MORGAN PARK | Unverified | - | - |
| 25-29-105-009-0000 | 1405 W 120TH ST | Owned by City - | RS-2 | 34 WEST PULLMAN | Unverified | - | - |
| 25-21-425-035-0000 | 204 W 119TH ST | Owned by City - | B1-1 | 34 WEST PULLMAN | Unverified | - | - |
| 25-16-206-095-0000 | 334 W 104TH PL | Owned by City - | RS-2 | 34 ROSELAND | Partially Verified | - | - |
| 25-28-104-026-0000 25-28-201-010-0000 | 548 W 120TH ST 301 W 119TH ST | Owned by City - Owned by City - | RT-4 B1-1 | 34 WEST PULLMAN 34 WEST PULLMAN | Unverified Partially Verified | - | |
| 25-28-201-010-0000 | | | B1-1 B1-1 | 34 WEST PULLMAN | Unverified | _ | |
| 25-21-331-029-0000 | 624 W 119TH ST 11653 S YALE AVE | Owned by City - Owned by City - | RS-3 | 34 WEST PULLMAN | Unverified | _ | - |
| 25-21-411-019-0000 25-21-334-026-0000 | 448 W 119TH ST | Owned by City - | RS-3 B1-1 | 34 WEST PULLMAN | Unverified | _ | _ |
| 25-16-423-008-0000 | 337 W 110TH ST | Owned by City - | RS-3 | 34 ROSELAND | Partially Verified | _ | _ |
| 25-21-422-012-0000 | 11831 S STEWART AVE | Owned by City - | RS-3 | 34 WEST PULLMAN | Unverified | - | - |
| 25-28-116-014-0000 | 12135 S HALSTED ST | Owned by City - | C1-1 | 34 WEST PULLMAN | Unverified | _ | - |
| 25-28-116-014-0000 | 217 W 111TH ST | Owned by City - | B3-1 | 34 ROSELAND | Unverified | _ | _ |
| 25-21-410-007-0000 | 11619 S PRINCETON AVE | Owned by City - | RS-3 | 34 WEST PULLMAN | Unverified | _ | - |
| 25-28-304-014-0000 | 12327 S WALLACE ST | Owned by City - | RS-3 | 34 WEST PULLMAN | Unverified | _ | _ |
| 25-21-414-011-0000 | 11727 S STEWART AVE | Owned by City - | RS-3 | 34 WEST PULLMAN | Unverified | - | _ |
| 25-17-303-006-0000 | 10726 S LOOMIS ST | Owned by City - | RS-3 | 34 MORGAN PARK | Partially Verified | - | _ |
| 25-21-230-014-0000 | 11 W 114TH PL | Owned by City - | RS-3 | 34 ROSELAND | Partially Verified | - | |
| 25-28-110-001-0000 | 657 W 120TH ST | Owned by City - | RT-4 | 34 WEST PULLMAN | Unverified | - | _ |
| 25-28-110-001-0000 | 12120 S LOOMIS ST | Owned by City - | RT-4 | 34 WEST PULLMAN | Unverified | - | - |
| 25-28-101-012-0000 | 11917 S EMERALD AVE | Owned by City - | RS-3 | 34 WEST PULLMAN | Partially Verified | - | - |
| 25-29-109-031-0000 | 12100 S LOOMIS ST | Owned by City - | RT-4 | 34 WEST PULLMAN | Unverified | - | - |
| 25-29-210-033-0000 | 12138 S HALSTED ST | Owned by City - | M1-1 | 34 WEST PULLMAN | Unverified | - | - |
| 25-20-215-030-0000 | 11256 S CARPENTER ST | Owned by City - | RT-3.5 | 34 MORGAN PARK | Unverified | - | - |
| 25-20-419-010-0000 | 11827 S RACINE AVE | Owned by City - | PMD 10 | 34 WEST PULLMAN | Unverified | - | - |
| 25-28-201-001-0000 | 325 W 119TH ST | Owned by City - | B1-1 | 34 WEST PULLMAN | Unverified | - | - |
| 25-29-109-024-0000 | 12110 S LOOMIS ST | Owned by City - | RT-4 | 34 WEST PULLMAN | Unverified | - | - |
| 25-21-404-016-0000 | 11533 S WENTWORTH AVE | Owned by City - | RS-3 | 34 WEST PULLMAN | Unverified | - | - |
| 25-28-103-040-0000 | 610 W 120TH ST | Owned by City - | RT-4 | 34 WEST PULLMAN | Partially Verified | - | - |
| 25-21-404-036-0000 | 11530 S LA SALLE ST | Owned by City - | RS-3 | 34 WEST PULLMAN | Unverified | - | - |
| 25-28-110-010-0000 | 12027 S UNION AVE | Owned by City - | RS-3 | 34 WEST PULLMAN | Unverified | - | - |
| 25-16-218-002-0000 | 10641 S WENTWORTH AVE | Owned by City - | B3-1 | 34 ROSELAND | Unverified | - | - |
| 25-18-416-002-0000 | 11008 S ASHLAND AVE | Owned by City - | RS-3 | 34 MORGAN PARK | Unverified | - | - |
| 25-19-202-021-0000 | 11235 S VINCENNES AVE | Owned by City - | RS-2 | 34 MORGAN PARK | Partially Verified | - | - |
| 25-28-105-008-0000 | 505 W 119TH ST | Owned by City - | B1-1 | 34 WEST PULLMAN | Partially Verified | Ē | - |
| 25-28-109-004-0000 | 717 W 120TH ST | Owned by City - | RS-3 | 34 WEST PULLMAN | Partially Verified | - | - |
| | | | | | | | |
| | | | | | | | |

| 25-29-109-030-0000 | 12124 S LOOMIS ST | Owned by City | - | RT-4 | 34 WEST PULLMAN | Unverified | - |
|------------------------------------------|----------------------------------------------|--------------------------------|---|--------------|-----------------------------------------|------------------------------------------|-------------|
| 25-29-201-024-0000 | 919 W 119TH ST | Owned by City | - | PMD 10 | 34 WEST PULLMAN | Partially Verified | - |
| 25-16-329-007-0000 25-16-500-006-0000 | 11032 S EGGLESTON AVE 348 W 105TH ST | Owned by City Owned by City | - | M1-1 RS-2 | 34 ROSELAND 34 ROSELAND | Partially Verified Unverified | - |
| 25-19-218-001-0000 | 11301 S VINCENNES AVE | Owned by City | - | RS-2 RS-2 | 34 MORGAN PARK | Unverified | |
| 25-28-116-009-0000 | 12123 S HALSTED ST | Owned by City | | C1-1 | 34 WEST PULLMAN | Unverified | |
| 25-21-421-058-0000 | 11727 S LAFAYETTE AVE | Owned by City | - | RS-3 | 34 WEST PULLMAN | Unverified | = = |
| 25-17-303-025-0000 | 10730 S LOOMIS ST | Owned by City | - | RS-3 | 34 MORGAN PARK | Unverified | |
| 25-21-327-004-0000 | 749 W 118TH ST | Owned by City | - | C1-1 | 34 WEST PULLMAN | Unverified | = = |
| 25-17-324-011-0000 | 1333 W 109TH PL | Owned by City | - | RS-3 | 34 MORGAN PARK | Partially Verified | - |
| 25-16-214-020-0000 25-29-109-021-0000 | 10559 S LA SALLE ST 12102 S LOOMIS ST | Owned by City Owned by City | - | RS-3 RT-4 | 34 ROSELAND 34 WEST PULLMAN | Partially Verified Unverified | |
| 25-17-319-032-0000 | 1338 W 109TH PL | Owned by City | _ | RS-3 | 34 MORGAN PARK | Unverified | = = |
| 25-28-111-021-0000 | 605 W 120TH ST | Owned by City | - | RT-4 | 34 WEST PULLMAN | Partially Verified | |
| 25-20-111-020-0000 | 1209 W 112TH ST | Owned by City | - | RS-2 | 34 MORGAN PARK | Partially Verified | 6/14/2018 - |
| 25-21-400-007-0000 | 343 W 115TH ST | Owned by City | - | RS-3 | 34 WEST PULLMAN | Unverified | - |
| 25-21-329-036-0000 | 724 W 119TH ST | Owned by City | - | B1-1 | 34 WEST PULLMAN | Unverified | - |
| 25-28-109-008-0000 25-19-224-039-0000 | 709 W 120TH ST 1930 W 115TH ST | Owned by City Owned by City | - | RT-4 B1-1 | 34 WEST PULLMAN 34 MORGAN PARK | Unverified Unverified | - |
| 25-21-411-016-0000 | 11647 S YALE AVE | Owned by City | - | RS-3 | 34 WEST PULLMAN | Partially Verified | |
| 25-28-103-044-0000 | 600 W 120TH ST | Owned by City | - | RT-4 | 34 WEST PULLMAN | Unverified | |
| 25-29-209-015-0000 | 12143 S PEORIA ST | Owned by City | - | PMD 10 | 34 WEST PULLMAN | Partially Verified | - |
| 25-21-213-005-0000 | 241 W 112TH PL | Owned by City | - | RS-3 | 34 ROSELAND | Partially Verified | - |
| 25-16-213-027-0000 | 10605 S WENTWORTH AVE | Owned by City | - | RS-3 | 34 ROSELAND | Unverified | - |
| 25-19-406-016-0000 25-09-325-037-0000 | 11612 S WATKINS AVE 10210 S UNION AVE | Owned by City Owned by City | - | RS-2 RS-2 | 34 MORGAN PARK 34 WASHINGTON HEIGHTS | Unverified Partially Verified | - |
| 25-17-323-009-0000 | 1415 W 109TH PL | Owned by City | _ | RS-3 | 34 MORGAN PARK | Unverified | = = |
| 25-28-104-005-0000 | 543 W 119TH ST | Owned by City | - | B1-1 | 34 WEST PULLMAN | Unverified | |
| 25-17-320-039-0000 | 1202 W 109TH PL | Owned by City | - | RS-3 | 34 MORGAN PARK | Unverified | = = |
| 25-20-306-010-0000 | 1235 W 115TH ST | Owned by City | - | B3-2 | 34 WEST PULLMAN | Unverified | - |
| 25-17-320-006-0000 | 1245 W 109TH ST | Owned by City | - | RS-3 | 34 MORGAN PARK | Unverified | - |
| 25-21-401-007-0000 25-29-210-027-0000 | 307 W 115TH ST 12116 S HALSTED ST | Owned by City Owned by City | - | RS-3 M1-1 | 34 WEST PULLMAN 34 WEST PULLMAN | Unverified Unverified | |
| 25-20-225-018-0000 | 1004 W 115TH ST | Owned by City | - | RS-2 | 34 MORGAN PARK | Unverified | |
| 25-28-118-008-0000 | 12121 S UNION AVE | Owned by City | - | RS-3 | 34 WEST PULLMAN | Unverified | - |
| 25-21-331-036-0000 | 600 W 119TH ST | Owned by City | - | B1-1 | 34 WEST PULLMAN | Unverified | = = |
| 25-17-326-009-0000 | 1529 W 110TH ST | Owned by City | - | RS-3 | 34 MORGAN PARK | Partially Verified | - |
| 25-21-404-037-0000 | 11532 S LA SALLE ST | Owned by City | - | RS-3 | 34 WEST PULLMAN | Unverified | - |
| 25-28-110-007-0000 25-21-214-018-0000 | 12015 S UNION AVE 144 W 113TH ST | Owned by City Owned by City | - | RS-3 RS-3 | 34 WEST PULLMAN 34 ROSELAND | Partially Verified Unverified | |
| 25-20-215-045-0000 | 11326 S CARPENTER ST | Owned by City | - | RS-2 | 34 MORGAN PARK | Unverified | |
| 25-21-322-007-0000 | 11755 S LOWE AVE | Owned by City | - | RS-3 | 34 WEST PULLMAN | Unverified | - |
| 25-29-201-020-0000 | 11918 S PEORIA ST | Owned by City | - | PMD 10 | 34 WEST PULLMAN | Partially Verified | = = |
| 25-21-334-025-0000 | 452 W 119TH ST | Owned by City | - | B1-1 | 34 WEST PULLMAN | Unverified | - |
| 25-20-412-021-0000 | 11629 S GREEN ST | Owned by City | - | RS-3 | 34 WEST PULLMAN | Unverified | - |
| 25-28-111-009-0000 25-28-104-008-0000 | 12025 S LOWE AVE 535 W 119TH ST | Owned by City Owned by City | - | RS-3 B1-1 | 34 WEST PULLMAN 34 WEST PULLMAN | Unverified Unverified | - |
| 25-16-206-137-0000 | 334 W 104TH PL | Owned by City | - | RS-2 | 34 ROSELAND | Partially Verified | |
| 25-28-104-031-0000 | 11928 S PARNELL AVE | Owned by City | - | RS-3 | 34 WEST PULLMAN | Unverified | - |
| 25-29-109-022-0000 | 12106 S LOOMIS ST | Owned by City | - | RT-4 | 34 WEST PULLMAN | Unverified | |
| 25-20-225-019-0000 | 1000 W 115TH ST | Owned by City | - | RS-2 | 34 MORGAN PARK | Unverified | - |
| 25-28-118-010-0000 25-28-113-020-0000 | 12127 S UNION AVE 12049 S PARNELL AVE | Owned by City Owned by City | - | RS-3 RS-3 | 34 WEST PULLMAN 34 WEST PULLMAN | Unverified Unverified | - |
| 25-28-201-009-0000 | 305 W 119TH ST | Owned by City | - | B1-1 | 34 WEST PULLMAN | Unverified | |
| 25-28-200-006-0000 | 345 W 119TH ST | Owned by City | - | B1-1 | 34 WEST PULLMAN | Unverified | _ |
| 25-21-421-023-0000 | 11749 S LAFAYETTE AVE | Owned by City | - | RS-3 | 34 WEST PULLMAN | Unverified | = = |
| 25-19-203-014-0000 | 1601 W 111TH ST | Owned by City | - | B3-1 | 34 MORGAN PARK | Partially Verified | - |
| 25-21-421-024-0000 | 11751 S LAFAYETTE AVE | Owned by City | - | RS-3 | 34 WEST PULLMAN | Unverified | - |
| 25-21-407-009-0000 25-28-104-034-0000 | 11537 S LAFAYETTE AVE 11936 S PARNELL AVE | Owned by City Owned by City | - | RS-3 RS-3 | 34 WEST PULLMAN 34 WEST PULLMAN | Unverified Unverified | - |
| 25-20-421-041-0000 | 902 W 119TH ST | Owned by City | _ | B3-1 | 34 WEST PULLMAN | Partially Verified | = = |
| 25-28-105-005-0000 | 515 W 119TH ST | Owned by City | - | B1-1 | 34 WEST PULLMAN | Unverified | |
| 25-20-416-048-0000 | 11746 S SANGAMON ST | Owned by City | - | RS-3 | 34 WEST PULLMAN | Unverified | - |
| 25-21-417-047-0000 | 11718 S WENTWORTH AVE | Owned by City | - | RS-3 | 34 WEST PULLMAN | Partially Verified | - |
| 25-21-330-002-0000 25-19-414-034-0000 | 11805 S UNION AVE 11846 S WATKINS AVE | Owned by City Owned by City | - | RS-3 RS-2 | 34 WEST PULLMAN 34 MORGAN PARK | Unverified Unverified | - |
| 25-28-202-002-0000 | 247 W 119TH ST | Owned by City | - | R3-2 B1-1 | 34 WEST PULLMAN | Unverified | |
| 25-18-416-003-0000 | 11014 S ASHLAND AVE | Owned by City | - | RS-3 | 34 MORGAN PARK | Partially Verified | _ |
| 25-17-328-001-0000 | 1435 W 110TH ST | Owned by City | - | RS-3 | 34 MORGAN PARK | Unverified | = = |
| 25-29-104-005-0000 | 1447 W 120TH ST | Owned by City | - | RS-2 | 34 WEST PULLMAN | Unverified | - |
| 25-21-316-005-0000 | 11610 S STEWART AVE | Owned by City | - | RS-2 | 34 WEST PULLMAN | Unverified | - |
| 25-16-329-008-0000 25-16-429-014-0000 | 11041 S EGGLESTON AVE 105 W 110TH PL | Owned by City Owned by City | - | M1-1 RS-3 | 34 ROSELAND 34 ROSELAND | Partially Verified Partially Verified | |
| 25-17-331-026-0000 | 1454 W 111TH ST | Owned by City | - | RT-4 | 34 MORGAN PARK | Unverified | |
| 25-28-110-023-0000 | 639 W 120TH ST | Owned by City | - | RT-4 | 34 WEST PULLMAN | Partially Verified | = = |
| 25-29-105-007-0000 | 1409 W 120TH ST | Owned by City | - | RS-2 | 34 WEST PULLMAN | Unverified | - |
| 25-17-319-038-0000 | 1322 W 109TH PL | Owned by City | - | RS-3 | 34 MORGAN PARK | Unverified | - |
| 25-19-224-040-0000 | 1930 W 115TH ST | Owned by City | - | B1-1 | 34 MORGAN PARK | Unverified | - |
| 25-28-116-013-0000 25-29-105-049-0000 | 12133 S HALSTED ST 1419 W 120TH ST | Owned by City Owned by City | - | C1-1 RS-2 | 34 WEST PULLMAN 34 WEST PULLMAN | Unverified Unverified | |
| 25-28-112-002-0000 | 555 W 120TH ST | Owned by City | - | RT-4 | 34 WEST PULLMAN | Unverified | _ |
| 25-16-206-097-0000 | 340 W 105TH ST | Owned by City | - | RS-2 | 34 ROSELAND | Partially Verified | - |
| 25-29-209-016-0000 | 12145 S PEORIA ST | Owned by City | - | PMD 10 | 34 WEST PULLMAN | Partially Verified | |
| 25-17-330-048-0000 | 1200 W 110TH PL | Owned by City | - | RS-3 | 34 MORGAN PARK | Unverified | - |
| 25-16-500-005-0000 25-17-318-006-0000 | 334 W 104TH PL 1427 W 109TH ST | Owned by City Owned by City | - | RS-2 RS-3 | 34 ROSELAND 34 MORGAN PARK | Unverified Unverified | - |
| 25-20-119-051-0000 | 1534 W 114TH PL | Owned by City Owned by City | - | RS-3 RS-2 | 34 MORGAN PARK | Unverified | |
| 25-17-334-046-0000 | 1217 W 110TH PL | Owned by City | - | RS-3 | 34 MORGAN PARK | Unverified | - |
| 25-28-102-041-0000 | 642 W 120TH ST | Owned by City | - | RT-4 | 34 WEST PULLMAN | Unverified | - |
| 25-28-128-014-0000 | 12239 S WALLACE ST | Owned by City | - | RS-3 | 34 WEST PULLMAN | Unverified | - |
| 25-21-216-022-0000 | 335 W 113TH ST | Owned by City | - | RS-3 | 34 ROSELAND | Unverified | |
| 25-16-206-096-0000 25-20-200-018-0000 | 334 W 104TH PL 1117 W 111TH ST | Owned by City Owned by City | - | RS-2 C1-1 | 34 ROSELAND 34 MORGAN PARK | Partially Verified Unverified | |
| 25-28-105-006-0000 | 513 W 119TH ST | Owned by City | - | B1-1 | 34 WEST PULLMAN | Unverified | - |
| 25-28-107-014-0000 | 11927 S EGGLESTON AVE | Owned by City | - | RS-3 | 34 WEST PULLMAN | Unverified | |
| 25-16-402-014-0000 | 219 W 107TH PL | Owned by City | - | RS-2 | 34 ROSELAND | Unverified | - |
| 25-28-305-020-0000 | 12337 S PARNELL AVE | Owned by City | - | RS-3 | 34 WEST PULLMAN | Unverified | - |
| 25-28-112-004-0000 25-21-406-016-0000 | 12009 S WALLACE ST 11559 S PERRY AVE | Owned by City Owned by City | - | RS-3 RS-3 | 34 WEST PULLMAN 34 WEST PULLMAN | Unverified Unverified | - |
| 25-17-303-021-0000 | 10734 S LOOMIS ST | Owned by City | - | RS-3 | 34 MORGAN PARK | Partially Verified | |
| 25-28-126-013-0000 | 12241 S UNION AVE | Owned by City | - | RS-3 | 34 WEST PULLMAN | Unverified | |
| | | | | | | | |

| 25-28-102-035-0000 | 11944 S LOWE AVE | Owned by City - | RS-3 | 34 WEST PULLMAN | Unverified | |
|------------------------------------------|-------------------------------------------|------------------------------------|---------------|-------------------------------------------|--------------------------|---------------------------|
| 25-28-111-022-0000 | 603 W 120TH ST | Owned by City - | RT-4 | 34 WEST PULLMAN | Partially Verified | |
| 25-21-417-024-0000 | 11726 S WENTWORTH AVE | Owned by City - | RS-3 | 34 WEST PULLMAN | Unverified | - |
| 25-21-401-006-0000 | 309 W 115TH ST | Owned by City - Owned by City - | RS-3 | 34 WEST PULLMAN | Unverified | - |
| 25-21-428-024-0000 25-28-201-002-0000 | 11824 S LAFAYETTE AVE 321 W 119TH ST | Owned by City - Owned by City - | RS-3 B1-1 | 34 WEST PULLMAN 34 WEST PULLMAN | Unverified Unverified | |
| 25-21-330-042-0000 | 642 W 119TH ST | Owned by City - | B1-1 | 34 WEST PULLMAN | Unverified | _ |
| 25-21-320-004-0000 | 11749 S HALSTED ST | Owned by City - | RS-2 | 34 WEST PULLMAN | Unverified | |
| 25-28-111-008-0000 | 12021 S LOWE AVE | Owned by City - | RS-3 | 34 WEST PULLMAN | Unverified | |
| 25-28-118-035-0000 | 12111 S UNION AVE | Owned by City - | RS-3 | 34 WEST PULLMAN | Unverified | |
| 25-29-210-037-0000 | 12148 S HALSTED ST | Owned by City - | M1-1 | 34 WEST PULLMAN | Unverified | - |
| 25-21-424-035-0000 25-17-310-005-0000 | 244 W 119TH ST 10817 S BISHOP ST | Owned by City - Owned by City - | RS-3 RT-4 | 34 WEST PULLMAN 34 MORGAN PARK | Unverified Unverified | |
| 25-17-315-013-0000 | 1215 W 108TH PL | Owned by City - | RS-3 | 34 MORGAN PARK | Unverified | |
| 25-21-307-023-0000 | 508 W 116TH ST | Owned by City - | RS-2 | 34 WEST PULLMAN | Unverified | _ |
| 25-16-415-010-0000 | 331 W 109TH ST | Owned by City - | RS-3 | 34 ROSELAND | Partially Verified | |
| 25-28-103-018-0000 | 11939 S LOWE AVE | Owned by City - | RS-3 | 34 WEST PULLMAN | Unverified | |
| 25-21-421-034-0000 | 11626 S STATE ST | Owned by City - | RS-3 | 34 WEST PULLMAN | Unverified | - |
| 25-17-311-023-0000 | 10840 S LOOMIS ST | Owned by City - | POS-2 | 34 MORGAN PARK | Unverified | - |
| 13-34-415-020-0000 13-14-114-004-0000 | 1850 N PULASKI RD 4559 N PULASKI RD | Owned by City - Owned by City - | RS-3 B1-1 | 35 HERMOSA 35 ALBANY PARK | Unverified Unverified | |
| 13-26-408-025-0000 | 2631 N MILWAUKEE AVE | Owned by City - | B3-3 | 35 LOGAN SQUARE | Partially Verified | 9/10/1969 - |
| 13-14-114-005-0000 | 4555 N PULASKI RD | Owned by City - | B1-1 | 35 ALBANY PARK | Unverified | - |
| 13-14-114-001-0000 | 4561 N HARDING AVE | Owned by City - | RS-3 | 35 ALBANY PARK | Unverified | |
| 13-26-217-058-0000 | 2900 N DAWSON AVE | Owned by City - | RS-3 | 35 AVONDALE | Partially Verified | 3/12/2029 - |
| 25-34-106-008-0000 | 3853 W FULLERTON AVE | Owned by City - | B3-1 | 35 LOGAN SQUARE | Unverified | - |
| 13-14-114-002-0000 13-26-217-061-0000 | 4555 N PULASKI RD 2846 N DAWSON AVE | Owned by City - Owned by City - | B1-1 RS-3 | 35 ALBANY PARK 35 AVONDALE | Unverified Unverified | - |
| 13-14-114-003-0000 | 4553 N PULASKI RD | Owned by City - | B1-1 | 35 ALBANY PARK | Unverified | |
| 13-14-118-051-0000 | 4542 N LAWNDALE AVE | Owned by City - | RS-2 | 35 ALBANY PARK | Partially Verified | 4/14/1981 - |
| 13-26-217-010-0000 | 2979 N WISNER AVE | Owned by City - | RS-3 | 35 AVONDALE | Unverified | - ' ' - |
| 13-35-212-010-0000 | 3545 W LYNDALE ST | Owned by City - | RS-3 | 35 LOGAN SQUARE | Partially Verified | - |
| 13-26-226-031-0000 | 2811 N KIMBALL AVE | Owned by City - | B1-3 | 35 AVONDALE | Partially Verified | |
| 13-26-217-060-0000 | 2846 N DAWSON AVE | Owned by City - | RS-3 | 35 AVONDALE | Unverified | - |
| 13-26-217-059-0000 13-33-106-005-0000 | 2846 N DAWSON AVE 2249 N LOREL AVE | Owned by City - Owned by City - | RS-3 RS-3 | 35 AVONDALE 36 BELMONT CRAGIN | Unverified Verified | 9/16/2011 - |
| 13-32-104-005-0000 | 6147 W FULLERTON AVE | Owned by City - | B3-1 | 36 BELMONT CRAGIN | Unverified | |
| 13-33-223-044-0000 | 2046 N LEAMINGTON AVE | Owned by City - | RS-3 | 36 BELMONT CRAGIN | Unverified | _ |
| 16-11-302-038-0000 | 3842 W LAKE ST | Owned by City - | PMD 9 | 37 WEST GARFIELD PARK | Partially Verified | 7/17/1998 - |
| 16-03-429-032-0000 | 4122 W CHICAGO AVE | Owned by City - | C3-1 | 37 HUMBOLDT PARK | Unverified | |
| 16-11-300-011-0000 | 349 N PULASKI RD | Owned by City - | PMD 9 | 37 WEST GARFIELD PARK | Verified | 7/17/1998 - |
| 16-11-300-014-0000 | 335 N PULASKI RD | Owned by City - Owned by City - | PMD 9 | 37 WEST GARFIELD PARK | Verified | 7/17/1998 - |
| 16-11-129-023-0000 16-11-129-017-0000 | 403 N AVERS AVE 417 N AVERS AVE | Owned by City - Owned by City - | RS-3 RS-3 | 37 HUMBOLDT PARK 37 HUMBOLDT PARK | Unverified Unverified | |
| 16-11-127-039-0000 | 426 N SPRINGFIELD AVE | Owned by City - | RS-3 | 37 HUMBOLDT PARK | Unverified | - |
| 16-11-129-036-0000 | 426 N HAMLIN AVE | Owned by City - | RT-4 | 37 HUMBOLDT PARK | Unverified | |
| 16-11-129-034-0000 | 430 N HAMLIN AVE | Owned by City - | RT-4 | 37 HUMBOLDT PARK | Unverified | |
| 16-11-127-011-0000 | 435 N HARDING AVE | Owned by City - | RS-3 | 37 HUMBOLDT PARK | Unverified | |
| 16-11-112-003-0000 | 3853 W HURON ST | Owned by City - | RS-3 | 37 HUMBOLDT PARK | Unverified | - |
| 16-11-101-035-0000 16-11-110-030-0000 | 714 N SPRINGFIELD AVE 3938 W OHIO ST | Owned by City - Owned by City - | RS-3 RS-3 | 37 HUMBOLDT PARK 37 HUMBOLDT PARK | Unverified Unverified | |
| 16-11-112-045-0000 | 3842 W OHIO ST | Owned by City - | RS-3 | 37 HUMBOLDT PARK | Unverified | |
| 16-11-109-002-0000 | 3961 W ERIE ST | Owned by City - | RS-3 | 37 HUMBOLDT PARK | Unverified | _ |
| 16-11-109-003-0000 | 3959 W ERIE ST | Owned by City - | RS-3 | 37 HUMBOLDT PARK | Unverified | |
| 16-09-123-034-0000 | 424 N LOCKWOOD AVE | Owned by City - | RS-3 | 37 AUSTIN | Unverified | |
| 16-09-216-019-0000 | 515 N LARAMIE AVE | Owned by City - | RS-3 | 37 AUSTIN | Unverified | - |
| 16-04-324-004-0000 16-09-124-012-0000 | 843 N CENTRAL AVE 5241 W FERDINAND ST | Owned by City - Owned by City - | RS-3 RS-3 | 37 AUSTIN 37 AUSTIN | Verified Verified | 11/16/2005 - |
| 16-04-424-027-0000 | 5108 W CHICAGO AVE | Owned by City - Owned by City - | B3-1 | 37 AUSTIN | Verified | 6/20/1984 - 7/3/2017 - |
| 16-02-300-018-0000 | 1101 N PULASKI RD | Owned by City - | B3-1 | 37 HUMBOLDT PARK | Unverified | |
| 16-09-124-026-0000 | 5234 W KINZIE ST | Owned by City - | POS-2 | 37 AUSTIN | Partially Verified | 5/1/2003 - |
| 16-11-304-014-0000 | 3828 W LAKE ST | Owned by City - | B3-3 | 37 WEST GARFIELD PARK | Unverified | |
| 16-11-302-033-0000 | 3858 W LAKE ST | Owned by City - | PMD 9 | 37 WEST GARFIELD PARK | Partially Verified | 7/7/1998 - |
| 16-11-109-005-0000 16-03-429-033-0000 | 3955 W ERIE ST 4120 W CHICAGO AVE | Owned by City - | RS-3 C3-1 | 37 HUMBOLDT PARK 37 HUMBOLDT PARK | Unverified Unverified | - |
| 16-11-112-012-0000 | 643 N SPRINGFIELD AVE | Owned by City - Owned by City - | RS-3 | 37 HUMBOLDT PARK | Unverified | |
| 16-11-127-046-0000 | 406 N SPRINGFIELD AVE | Owned by City - | RS-3 | 37 HUMBOLDT PARK | Unverified | _ |
| 16-11-127-038-0000 | 428 N SPRINGFIELD AVE | Owned by City - | RS-3 | 37 HUMBOLDT PARK | Unverified | |
| 16-11-128-006-0000 | 449 N SPRINGFIELD AVE | Owned by City - | RS-3 | 37 HUMBOLDT PARK | Unverified | |
| 16-11-128-004-0000 | 3851 W FERDINAND ST | Owned by City - | RS-3 | 37 HUMBOLDT PARK | Unverified | - |
| 16-11-100-032-0000 16-11-102-024-0000 | 722 N HARDING AVE 728 N AVERS AVE | Owned by City - Owned by City - | RS-3 RS-3 | 37 HUMBOLDT PARK 37 HUMBOLDT PARK | Unverified Unverified | - |
| 16-11-102-024-0000 | 3836 W OHIO ST | Owned by City - | RS-3 | 37 HUMBOLDT PARK | Unverified | - |
| 16-11-112-049-0000 | 3832 W OHIO ST | Owned by City - | RS-3 | 37 HUMBOLDT PARK | Partially Verified | 3/6/1986 - |
| 16-11-110-012-0000 | 3943 W ONTARIO ST | Owned by City - | RS-3 | 37 HUMBOLDT PARK | Unverified | - |
| 16-09-211-019-0000 | 4907 W HURON ST | Owned by City - | RS-3 | 37 AUSTIN | Unverified | |
| 16-09-221-014-0000 | 4823 W OHIO ST | Owned by City - | RS-3 | 37 AUSTIN | Unverified | - |
| 16-09-228-003-0000 16-02-302-008-0000 | 4953 W FERDINAND ST 3835 W DIVISION ST | Owned by City - | RS-3 | 37 AUSTIN | Unverified | - |
| 16-04-414-028-0000 | 1022 N CICERO AVE | Owned by City - Owned by City - | B3-1 C1-1 | 37 HUMBOLDT PARK 37 AUSTIN | Unverified Unverified | |
| 16-09-230-021-0000 | 4905 W HUBBARD ST | Owned by City - | RS-3 | 37 AUSTIN | Verified | 10/28/2011 - |
| 16-09-124-027-0000 | 5232 W KINZIE ST | Owned by City - | POS-2 | 37 AUSTIN | Partially Verified | 11/17/2000 - |
| 16-04-124-032-0000 | 5426 W POTOMAC AVE | Owned by City - | RS-3 | 37 AUSTIN | Verified | 9/21/2017 - |
| 16-11-302-035-0000 | 3852 W LAKE ST | Owned by City - | PMD 9 | 37 WEST GARFIELD PARK | Unverified | - |
| 16-11-126-026-0000 | 402 N HARDING AVE | Owned by City - | M1-1 | 37 HUMBOLDT PARK | Unverified | - |
| 16-11-129-018-0000 16-11-302-034-0000 | 415 N AVERS AVE 3854 W LAKE ST | Owned by City - Owned by City - | RS-3 PMD 9 | 37 HUMBOLDT PARK 37 WEST GARFIELD PARK | Unverified Unverified | |
| 16-11-300-041-0000 | 351 N PULASKI RD | Owned by City - | PMD 9 | 37 WEST GARFIELD PARK | Verified | 12/16/1998 - |
| 16-03-429-034-0000 | 4116 W CHICAGO AVE | Owned by City - | C3-1 | 37 HUMBOLDT PARK | Unverified | - |
| 16-11-109-007-0000 | 3951 W ERIE ST | Owned by City - | RS-3 | 37 HUMBOLDT PARK | Unverified | - |
| 16-11-127-024-0000 | 403 N HARDING AVE | Owned by City - | RS-3 | 37 HUMBOLDT PARK | Unverified | - |
| 16-11-126-022-0000 | 412 N HARDING AVE | Owned by City - | RS-3 | 37 HUMBOLDT PARK | Unverified | - |
| 16-11-111-022-0000 16-11-112-011-0000 | 656 N SPRINGFIELD AVE 3835 W HURON ST | Owned by City - Owned by City - | RS-3 RS-3 | 37 HUMBOLDT PARK 37 HUMBOLDT PARK | Unverified Unverified | |
| 16-11-100-034-0000 | 716 N HARDING AVE | Owned by City - | RM-5 | 37 HUMBOLDT PARK | Partially Verified | 11/14/1989 - |
| 16-11-102-007-0000 | 739 N SPRINGFIELD AVE | Owned by City - | C1-1 | 37 HUMBOLDT PARK | Verified | 11/21/2000 - |
| 16-11-102-006-0000 | 741 N SPRINGFIELD AVE | Owned by City - | C1-1 | 37 HUMBOLDT PARK | Unverified | |
| 16-11-110-028-0000 | 3942 W OHIO ST | Owned by City - | RS-3 | 37 HUMBOLDT PARK | Partially Verified | 6/29/1979 - |
| 16-11-112-021-0000 | 621 N SPRINGFIELD AVE | Owned by City - | RS-3 | 37 HUMBOLDT PARK | Unverified | |
| 16-00-206-024-0000 | 4952 W HURON ST | Owned by City | BC 3 | 37 ALISTINI | Unverified | _ |
| 16-09-206-024-0000 16-09-220-044-0000 | 4952 W HURON ST 4900 W RACE AVE | Owned by City - Owned by City - | RS-3 RS-3 | 37 AUSTIN 37 AUSTIN | Unverified Unverified | |

6/27/2017

| 16-04-425-028-0000 | 5058 W CHICAGO AVE | Owned by City - | B3-1 | 37 AUSTIN | Unverified | - |
|-------------------------------------------------------------------------------------------------------------------------------------------------------------------------------------------------------------------------------------------------------------------------------------------------------------------------------------------------------------------------------------------------------------------------------------------------------------------------------------------------------------------------------------------------------------------------------------------------------------------------------------------------------------------------------------------------------------------------------------------------------------------------------------------------------------------------------------------------------------------------------------------------------------------------------------------------------------------------------------------------------------------------------------------------------------------------------------------------------------------------------------------------------------------------------------------------------------------------------------------------------------------------------------------------------------------------------------------------------------------------------------------------------------------------------------------------------------------------------------------------------------------------------------------------------------------------------------------------------------------------------------------------------------------------------------------------------------------------------------------------------------------------------------------------|--------------------------------------------------------------------------------------------------------------------------------------------------------------------------------------------------------------------------------------------------------------------------------------------------------------------------------------------------------------------------------------------------------------------------------------------------------------------------------------------------------------------------------------------------------------------------------------------------------------------------------------------------------------------------------------------------------------------------------------------------------------------------------------------------------------------------------------------------------------------------------------------------------------------------------------------------------------------------------------------------------------------------------------------------------------------------------------------------------------------------------------------------------------------------------------------------------------------------------------------------------------------------------------------------------------------------------------------------------------------------------------------------------------------------------------------------------------------------------------------------------------------------------------------------------------------------------------------------------------------------------------------------------------------------------------------------------------------------------------------------------------------------------------------------------------------------------------------------------------------------------------------------------------------------------------------------------------------------------------------------------------------------------------------------------------------------------------------------------------------------------|-------------------------------------------------------------------------------------------------------------------------------------------------------------------------------------------------------------------------------------------------------------------------------------------------------------------------------------------------------------------------------------------------------------------------------------------------------------------------------------------------------------------------------------------------------------------------------------------------------------------------------------------------------------------------------------------------------------------------------------------------------------------------------------------------------------------------------------------------------------------------------------------------------------------------------------------------------------------------------------------------------------------------------------------------------------------------------------------------------------------------------------------------------------------------------------------------------------------------------------------------------------------|------------------------------------------------------------------------------------------------|--------------------------------------------------------------------------------------------------------------------------------------------------------------------------------------------------------------------------------------------------------------------------------------------------------------------------------------------------------------------------------------------------------------------------------------------------------------------------------------------------------------------------------------------------------------------------------------------------------------------------------------------------------------------------------------------------------------------------------------------------------------------------------------------------------------------------------------------------------------------------------------------------------------------------------------------------------------------------------------------------------------------------------------------------------------------------------------------------------------------------------------------------------------------------------------------------------------------------------------------------------------------------------------------------------------------------------------------------------------------------------------------------------------------------------------------------------------------------------------------------------------------------------------------------------------------------------------------------------------------------------------------------------------------------------------------------------------------------------------------------------------------------------------------------------------------------------------------------------------------------------------------------------------------------------------------------------------------------------------------------------------------------------------------------------------------------------------------------------------------------------|--------------------------------------------------------------------------------------------------------------------------------------------------------------------------------------------------------------------------------------------------------------------------------------------------------------------------------------------------------------------------------------------------------------------------------------------------------------------------------------------------------------------------------------------------------------------------------------------------------------------------------------------------------------------------------------------------------------------------------------------------------------------------------------------------------------------------------------------------------------------------------------------------------------------------------------------------------------------------------------------------------------------------------------------------------------------------------------------------------------------------------------------------------------------------------------------------------------------------------------------------------------------------------------------------------------------------------------------------------------------------------------------------------------------------------------------------------------------------------------------------------------------------------------------------------------------------------------------------------------------------------------------------------------------------------------------------------------------------------------------------------------------------------------------------------------------------------------------------------------------------------------------------------------------------------------------------------------------------------------------------------------------------------------------------------------------------------------------------------------------------------------------------------------------------------------------------------------------------------------------------------------------------------------------------------------------------------------------------------------------------------------------------------------------------------------------------------------------------------|-----------------------------------------------------------------------------------------------------------------------------------------------------------------------------------------------|
| 16-09-214-005-0000 | 4945 W ERIE ST | Owned by City - | RS-3 | 37 AUSTIN | Verified | 6/19/1997 - |
| 16-11-302-036-0000 | 3850 W LAKE ST | Owned by City - Owned by City - | PMD 9 | 37 WEST GARFIELD PARK | Unverified Unverified | |
| 16-11-120-032-0000 16-11-300-028-0000 | 3856 W FERDINAND ST 346 N HARDING AVE | Owned by City - Owned by City - | RS-3 PMD 9 | 37 HUMBOLDT PARK 37 WEST GARFIELD PARK | Verified | 12/4/1998 - |
| 16-11-109-008-0000 | 3949 W ERIE ST | Owned by City - | RS-3 | 37 HUMBOLDT PARK | Unverified | 12/4/1996 |
| 16-11-127-043-0000 | 412 N SPRINGFIELD AVE | Owned by City - | RS-3 | 37 HUMBOLDT PARK | Unverified | _ |
| 16-11-129-013-0000 | 425 N AVERS AVE | Owned by City - | RS-3 | 37 HUMBOLDT PARK | Unverified | _ |
| 16-11-128-005-0000 | 3849 W FERDINAND ST | Owned by City - | RS-3 | 37 HUMBOLDT PARK | Unverified | |
| 16-11-120-034-0000 | 3852 W FERDINAND ST | Owned by City - | RS-3 | 37 HUMBOLDT PARK | Unverified | - |
| 16-11-120-030-0000 | 516 N AVERS AVE | Owned by City - | RS-3 | 37 HUMBOLDT PARK | Unverified | - |
| 16-11-112-004-0000 | 3851 W HURON ST | Owned by City - | RS-3 | 37 HUMBOLDT PARK | Unverified | - |
| 16-11-100-037-0000 | 710 N HARDING AVE | Owned by City - | RS-3 | 37 HUMBOLDT PARK | Unverified | - |
| 16-11-101-042-0000 | 3908 W HURON ST 3963 W ERIE ST | Owned by City - Owned by City - | RS-3 RS-3 | 37 HUMBOLDT PARK | Unverified | - |
| 16-11-109-001-0000 16-11-112-046-0000 | 3840 W OHIO ST | Owned by City - Owned by City - | RS-3 | 37 HUMBOLDT PARK 37 HUMBOLDT PARK | Unverified Partially Verified | 2/21/1985 - |
| 16-11-110-016-0000 | 3960 W ONTARIO ST | Owned by City - | RS-3 | 37 HUMBOLDT PARK | Partially Verified | 4/23/1987 - |
| 16-09-124-031-0000 | 5220 W KINZIE ST | Owned by City - | POS-2 | 37 AUSTIN | Verified | 9/23/1997 - |
| 16-02-327-009-0000 | 835 N SPRINGFIELD AVE | Owned by City - | RS-3 | 37 HUMBOLDT PARK | Unverified | - |
| 16-02-327-044-0000 | 3854 W CHICAGO AVE | Owned by City - | B3-1 | 37 HUMBOLDT PARK | Verified | 12/27/2000 - |
| 16-09-212-042-0000 | 641 N LAMON AVE | Owned by City - | RS-3 | 37 AUSTIN | Unverified | - |
| 16-02-311-021-0000 | 1054 N AVERS AVE | Owned by City - | RS-3 | 37 HUMBOLDT PARK | Unverified | - |
| 13-33-408-036-0000 | 5148 W BLOOMINGDALE AVE | Owned by City - | RS-3 | 37 AUSTIN | Partially Verified | 10/9/1998 - |
| 16-11-302-027-0000 | 324 N AVERS AVE | Owned by City - | RS-3 PMD 9 | 37 WEST GARFIELD PARK | Unverified Verified | 12/16/1009 |
| 16-11-300-001-0000 16-11-112-013-0000 | 379 N PULASKI RD 641 N SPRINGFIELD AVE | Owned by City - Owned by City - | RS-3 | 37 WEST GARFIELD PARK 37 HUMBOLDT PARK | Unverified | 12/16/1998 - |
| 16-11-304-001-0000 | 345 N AVERS AVE | Owned by City - | RS-3 | 37 WEST GARFIELD PARK | Verified | 6/28/1976 - |
| 16-11-300-024-0000 | 346 N HARDING AVE | Owned by City - | PMD 9 | 37 WEST GARFIELD PARK | Verified | 10/7/1998 - |
| 16-11-300-025-0000 | 346 N HARDING AVE | Owned by City - | PMD 9 | 37 WEST GARFIELD PARK | Verified | 8/2/7786 - |
| 16-11-300-040-0000 | 367 N PULASKI RD | Owned by City - | PMD 9 | 37 WEST GARFIELD PARK | Verified | 12/16/1998 - |
| 16-11-303-007-0000 | 373 N AVERS AVE | Owned by City - | RS-3 | 37 WEST GARFIELD PARK | Unverified | |
| 16-11-109-006-0000 | 3953 W ERIE ST | Owned by City - | RS-3 | 37 HUMBOLDT PARK | Verified | 3/12/1998 - |
| 16-11-108-017-0000 | 3958 W ERIE ST | Owned by City - | RS-3 | 37 HUMBOLDT PARK | Unverified | |
| 16-11-303-021-0000 16-11-127-045-0000 | 378 N HAMLIN AVE 408 N SPRINGFIELD AVE | Owned by City - Owned by City - | RM-5 RS-3 | 37 WEST GARFIELD PARK 37 HUMBOLDT PARK | Partially Verified Unverified | 2/18/1986 - |
| 16-11-127-045-0000 | 409 N HARDING AVE | Owned by City - | RS-3 | 37 HUMBOLDT PARK | Partially Verified | 11/17/2000 - |
| 16-11-127-013-0000 | 429 N HARDING AVE | Owned by City - | RS-3 | 37 HUMBOLDT PARK | Unverified | |
| 16-11-128-033-0000 | 434 N AVERS AVE | Owned by City - | RS-3 | 37 HUMBOLDT PARK | Unverified | - |
| 16-11-120-033-0000 | 3854 W FERDINAND ST | Owned by City - | RS-3 | 37 HUMBOLDT PARK | Unverified | |
| 16-11-100-026-0000 | 740 N HARDING AVE | Owned by City - | RS-3 | 37 HUMBOLDT PARK | Verified | 5/14/2001 - |
| 16-11-111-042-0000 | 600 N SPRINGFIELD AVE | Owned by City - | RS-3 | 37 HUMBOLDT PARK | Partially Verified | 1/31/1975 - |
| 16-11-111-041-0000 | 602 N SPRINGFIELD AVE | Owned by City - | RS-3 | 37 HUMBOLDT PARK | Unverified | |
| 16-11-110-006-0000 16-11-110-007-0000 | 3955 W ONTARIO ST 3953 W ONTARIO ST | Owned by City - Owned by City - | RS-3 RS-3 | 37 HUMBOLDT PARK 37 HUMBOLDT PARK | Verified Unverified | 2/23/1995 - |
| 16-09-124-025-0000 | 5236 W KINZIE ST | Owned by City - | POS-2 | 37 AUSTIN | Partially Verified | 5/1/2003 - |
| 16-02-325-033-0000 | 820 N HARDING AVE | Owned by City - | RS-3 | 37 HUMBOLDT PARK | Unverified | -,-, |
| 16-09-207-031-0000 | 4816 W HURON ST | Owned by City - | RS-3 | 37 AUSTIN | Unverified | |
| 16-09-304-009-0000 | 339 N LOREL AVE | Owned by City - | RS-3 | 37 AUSTIN | Unverified | - |
| 16-09-305-024-0000 | 300 N LATROBE AVE | Owned by City - | RS-3 | 37 AUSTIN | Unverified | - |
| 16-04-414-027-0000 | 1024 N CICERO AVE | Owned by City - | C1-1 RS-3 | 37 AUSTIN 37 AUSTIN | Unverified | - |
| 16-04-414-037-0000 | 4852 W AUGUSTA BLVD | Owned by City - | | | Unverified | • |
| 16-09-124-023-0000 | 52/12 W KINIZIE ST | | | | | 5/1/2003 - |
| 16-09-124-023-0000 16-11-127-048-0000 | 5242 W KINZIE ST 402 N SPRINGEIELD AVE | Owned by City - | POS-2 | 37 AUSTIN | Partially Verified | 5/1/2003 - |
| 16-09-124-023-0000 16-11-127-048-0000 16-03-429-031-0000 | 5242 W KINZIE ST 402 N SPRINGFIELD AVE 4124 W CHICAGO AVE | Owned by City - Owned by City - | | | | 5/1/2003 - |
| 16-11-127-048-0000 | 402 N SPRINGFIELD AVE | Owned by City - | POS-2 RS-3 | 37 AUSTIN 37 HUMBOLDT PARK | Partially Verified Unverified | |
| 16-11-127-048-0000 16-03-429-031-0000 16-11-300-029-0000 16-11-302-009-0000 | 402 N SPRINGFIELD AVE 4124 W CHICAGO AVE 346 N HARDING AVE 370 N AVERS AVE | Owned by City - | POS-2 RS-3 C3-1 PMD 9 RS-3 | 37 AUSTIN 37 HUMBOLDT PARK 37 HUMBOLDT PARK 37 WEST GARFIELD PARK 37 WEST GARFIELD PARK | Partially Verified Unverified Unverified Verified Unverified | - - |
| 16-11-127-048-0000 16-03-429-031-0000 16-11-300-029-0000 16-11-302-009-0000 16-11-303-006-0000 | 402 N SPRINGFIELD AVE 4124 W CHICAGO AVE 346 N HARDING AVE 370 N AVERS AVE 375 N AVERS AVE | Owned by City - | POS-2 RS-3 C3-1 PMD 9 RS-3 RS-3 | 37 AUSTIN 37 HUMBOLDT PARK 37 HUMBOLDT PARK 37 WEST GARFIELD PARK 37 WEST GARFIELD PARK 37 WEST GARFIELD PARK | Partially Verified Unverified Unverified Verified Unverified Unverified | - - 12/1/1998 - - |
| 16-11-127-048-0000 16-03-429-031-0000 16-11-300-029-0000 16-11-302-009-0000 16-11-303-006-0000 16-11-109-015-0000 | 402 N SPRINGFIELD AVE 4124 W CHICAGO AVE 346 N HARDING AVE 370 N AVERS AVE 375 N AVERS AVE 3935 W ERIE ST | Owned by City - | POS-2 RS-3 C3-1 PMD 9 RS-3 RS-3 | 37 AUSTIN 37 HUMBOLDT PARK 37 HUMBOLDT PARK 37 WEST GARFIELD PARK 37 WEST GARFIELD PARK 37 WEST GARFIELD PARK 37 HUMBOLDT PARK | Partially Verified Unverified Unverified Verified Unverified Unverified Unverified | - - |
| 16-11-127-048-0000 16-03-429-031-0000 16-11-300-029-0000 16-11-302-009-0000 16-11-303-006-0000 16-11-108-015-0000 | 402 N SPRINGFIELD AVE 4124 W CHICAGO AVE 346 N HARDING AVE 370 N AVERS AVE 375 N AVERS AVE 3935 W ERIE ST 3962 W ERIE ST | Owned by City - | POS-2 RS-3 C3-1 PMD 9 RS-3 RS-3 RS-3 | 37 AUSTIN 37 HUMBOLDT PARK 37 HUMBOLDT PARK 37 WEST GARFIELD PARK 37 WEST GARFIELD PARK 37 WEST GARFIELD PARK 37 HUMBOLDT PARK 37 HUMBOLDT PARK | Partially Verified Unverified Unverified Verified Unverified Unverified Unverified Unverified | - - 12/1/1998 - - |
| 16-11-127-048-0000 16-03-429-031-0000 16-11-300-029-0000 16-11-303-009-0000 16-11-303-006-0000 16-11-108-015-0000 16-11-108-015-0000 16-11-108-016-0000 | 402 N SPRINGFIELD AVE 4124 W CHICAGO AVE 346 N HARDING AVE 370 N AVERS AVE 375 N AVERS AVE 3935 W ERIE ST | Owned by City - | POS-2 RS-3 C3-1 PMD 9 RS-3 RS-3 RS-3 RS-3 | 37 AUSTIN 37 HUMBOLDT PARK 37 HUMBOLDT PARK 37 WEST GARFIELD PARK 37 WEST GARFIELD PARK 37 WEST GARFIELD PARK 37 HUMBOLDT PARK | Partially Verified Unverified Unverified Verified Unverified Unverified Unverified Unverified Unverified | 12/1/1998 - |
| 16-11-127-048-0000 16-03-429-031-0000 16-11-300-029-0000 16-11-302-009-0000 16-11-303-006-0000 16-11-108-015-0000 | 402 N SPRINGFIELD AVE 4124 W CHICAGO AVE 346 N HARDING AVE 370 N AVERS AVE 375 N AVERS AVE 3935 W ERIE ST 3962 W ERIE ST 3960 W ERIE ST | Owned by City - | POS-2 RS-3 C3-1 PMD 9 RS-3 RS-3 RS-3 | 37 AUSTIN 37 HUMBOLDT PARK 37 HUMBOLDT PARK 37 WEST GARFIELD PARK 37 WEST GARFIELD PARK 37 WEST GARFIELD PARK 37 HUMBOLDT PARK 37 HUMBOLDT PARK 37 HUMBOLDT PARK | Partially Verified Unverified Unverified Verified Unverified Unverified Unverified Unverified | 12/1/1998 - |
| 16-11-127-048-0000 16-03-429-031-0000 16-11-300-029-0000 16-11-302-009-0000 16-11-303-006-0000 16-11-108-015-0000 16-11-108-016-0000 16-11-127-025-0000 | 402 N SPRINGFIELD AVE 4124 W CHICAGO AVE 346 N HARDING AVE 370 N AVERS AVE 375 N AVERS AVE 3935 W ERIE ST 3962 W ERIE ST 3960 W ERIE ST 401 N HARDING AVE | Owned by City | POS-2 RS-3 C3-1 PMD 9 RS-3 RS-3 RS-3 RS-3 RS-3 RS-3 | 37 AUSTIN 37 HUMBOLDT PARK 37 HUMBOLDT PARK 37 WEST GARFIELD PARK 37 WEST GARFIELD PARK 37 WEST GARFIELD PARK 37 HUMBOLDT PARK | Partially Verified Unverified Unverified Verified Unverified Unverified Unverified Unverified Unverified Unverified Unverified Unverified | 12/1/1998 - |
| 16-11-127-048-0000 16-03-429-031-0000 16-11-300-029-0000 16-11-302-009-0000 16-11-302-009-0000 16-11-108-015-0000 16-11-108-015-0000 16-11-127-025-0000 16-11-127-025-0000 16-11-127-047-0000 16-11-127-047-0000 16-11-127-019-0000 | 402 N SPRINGFIELD AVE 4124 W CHICAGO AVE 346 N HARDING AVE 370 N AVERS AVE 375 N AVERS AVE 3935 W ERIE ST 3962 W ERIE ST 3960 W ERIE ST 401 N HARDING AVE 404 N SPRINGFIELD AVE 410 N SPRINGFIELD AVE 417 N HARDING AVE | Owned by City | POS-2 RS-3 C3-1 PMD 9 RS-3 RS-3 RS-3 RS-3 RS-3 RS-3 RS-3 RS-3 | 37 AUSTIN 37 HUMBOLDT PARK 37 HUMBOLDT PARK 37 WEST GARFIELD PARK 37 WEST GARFIELD PARK 37 WEST GARFIELD PARK 37 HUMBOLDT PARK | Partially Verified Unverified Unverified Verified Verified Unverified | 12/1/1998 - |
| 16-11-127-048-0000 16-03-429-031-0000 16-11-300-029-0000 16-11-303-006-0000 16-11-303-006-0000 16-11-108-015-0000 16-11-108-015-0000 16-11-127-025-0000 16-11-127-047-0000 16-11-127-047-0000 16-11-127-044-0000 16-11-127-019-0000 16-11-127-019-0000 | 402 N SPRINGFIELD AVE 4124 W CHICAGO AVE 346 N HARDING AVE 370 N AVERS AVE 375 N AVERS AVE 375 N AVERS AVE 3935 W ERIE ST 3960 W ERIE ST 3960 W ERIE ST 401 N HARDING AVE 404 N SPRINGFIELD AVE 410 N SPRINGFIELD AVE 417 N HARDING AVE 436 N HARDING AVE | Owned by City - | POS-2 RS-3 C3-1 PMD 9 RS-3 RS-3 RS-3 RS-3 RS-3 RS-3 RS-3 RS-3 | 37 AUSTIN 37 HUMBOLDT PARK 37 HUMBOLDT PARK 37 WEST GARFIELD PARK 37 WEST GARFIELD PARK 37 WEST GARFIELD PARK 37 HUMBOLDT PARK | Partially Verified Unverified Unverified Verified Unverified | 12/1/1998 - |
| 16-11-127-048-0000 16-03-429-031-0000 16-11-300-029-0000 16-11-303-006-0000 16-11-303-006-0000 16-11-108-015-0000 16-11-108-015-0000 16-11-127-025-0000 16-11-127-047-0000 16-11-127-047-0000 16-11-127-049-0000 16-11-129-032-0000 16-11-129-0010000 | 402 N SPRINGFIELD AVE 4124 W CHICAGO AVE 346 N HARDING AVE 370 N AVERS AVE 375 N AVERS AVE 3935 W ERIE ST 3962 W ERIE ST 3960 W ERIE ST 401 N HARDING AVE 404 N SPRINGFIELD AVE 410 N SPRINGFIELD AVE 417 N HARDING AVE 436 N HAMLIN AVE 461 N AVERS AVE | Owned by City - | POS-2 RS-3 C3-1 PMD 9 RS-3 RS-3 RS-3 RS-3 RS-3 RS-3 RS-3 RS-3 | 37 AUSTIN 37 HUMBOLDT PARK 37 HUMBOLDT PARK 37 WEST GARFIELD PARK 37 WEST GARFIELD PARK 37 WEST GARRIELD PARK 37 HUMBOLDT PARK | Partially Verified Unverified Unverified Verified Unverified Unverified Unverified Unverified Unverified Unverified Unverified Unverified Unverified Unverified Unverified Unverified Unverified Unverified Unverified Unverified Unverified Unverified Unverified Unverified Unverified Unverified Unverified Unverified Unverified Unverified Unverified Unverified Unverified Unverified Unverified Unverified Unverified Unverified Unverified Unverified Unverified Unverified Unverified Unverified Unverified Unverified Unverified Unverified Unverified Unverified Unverified Unverified Unverified Unverified Unverified Unverified Unverified Unverified Unverified Unverified Unverified Unverified Unverified Unverified Unverified Unverified Unverified Unverified Unverified Unverified Unverified Unverified Unverified Unverified Unverified Unverified Unverified Unverified Unverified Unverified Unverified Unverified Unverified Unverified Unverified Unverified Unverified Unverified Unverified Unverified Unverified Unverified Unverified Unverified Unverified Unverified Unverified Unverified Unverified Unverified Unverified Unverified Unverified Unverified Unverified Unverified Unverified Unverified Unverified Unverified Unverified Unverified Unverified Unverified Unverified Unverified Unverified Unverified Unverified Unverified Unverified Unverified Unverified Unverified Unverified Unverified Unverified Unverified Unverified Unverified Unverified Unverified Unverified Unverified Unverified Unverified Unverified Unverified Unverified Unverified Unverified Unverified Unverified Unverified Unverified Unverified Unverified Unverified Unverified Unverified Unverified Unverified Unverified Unverified Unverified Unverified Unverified Unverified Unverified Unverified Unverified Unverified Unverified Unverified Unverified Unverified Unverified Unverified Unverified Unverified | 12/1/1998 - |
| 16-11-127-048-0000 16-03-429-031-0000 16-11-302-099-0000 16-11-302-099-0000 16-11-302-099-0000 16-11-108-015-0000 16-11-108-015-0000 16-11-127-025-0000 16-11-127-047-0000 16-11-127-047-0000 16-11-127-019-0000 16-11-127-019-0000 16-11-129-019-0000 16-11-129-019-0000 16-11-129-019-0000 | 402 N SPRINGFIELD AVE 4124 W CHICAGO AVE 346 N HARDING AVE 370 N AVERS AVE 375 N AVERS AVE 3935 W ERIE ST 3962 W ERIE ST 3960 W ERIE ST 401 N HARDING AVE 404 N SPRINGFIELD AVE 410 N SPRINGFIELD AVE 417 N HARDING AVE 436 N HAMLIN AVE 458 N HAMLIN AVE 458 N HAMLIN AVE | Owned by City | POS-2 RS-3 C3-1 PMD 9 RS-3 RS-3 RS-3 RS-3 RS-3 RS-3 RS-3 RS-3 | 37 AUSTIN 37 HUMBOLDT PARK 37 HUMBOLDT PARK 37 WEST GARFIELD PARK 37 WEST GARFIELD PARK 37 WEST GARFIELD PARK 37 HUMBOLDT PARK | Partially Verified Unverified Verified Verified Verified Unverified | 12/1/1998 - |
| 16-11-127-048-0000 16-03-429-031-0000 16-11-300-029-0000 16-11-303-006-0000 16-11-303-006-0000 16-11-1303-006-0000 16-11-108-015-0000 16-11-108-016-0000 16-11-127-047-0000 16-11-127-047-0000 16-11-127-044-0000 16-11-129-0000 16-11-129-0000 16-11-129-00000 16-11-129-001-00000 16-11-129-001-00000 16-11-129-001-00000 16-11-129-001-00000 | 402 N SPRINGFIELD AVE 4124 W CHICAGO AVE 346 N HARDING AVE 370 N AVERS AVE 375 N AVERS AVE 375 N AVERS AVE 3935 W ERIE ST 3960 W ERIE ST 3960 W ERIE ST 401 N HARDING AVE 404 N SPRINGFIELD AVE 410 N SPRINGFIELD AVE 417 N HARDING AVE 436 N HARDING AVE 436 N HARDING AVE 458 N HARDING AVE 458 N HARMIN AVE 518 N AVERS AVE | Owned by City | POS-2 RS-3 C3-1 PMD 9 RS-3 RS-3 RS-3 RS-3 RS-3 RS-3 RS-3 RS-3 | 37 AUSTIN 37 HUMBOLDT PARK 37 HUMBOLDT PARK 37 WEST GARFIELD PARK 37 WEST GARFIELD PARK 37 WEST GARFIELD PARK 37 HUMBOLDT PARK | Partially Verified Unverified Verified Verified Unverified | 12/1/1998 |
| 16-11-127-048-0000 16-03-429-031-0000 16-11-300-029-0000 16-11-303-006-0000 16-11-303-006-0000 16-11-108-015-0000 16-11-108-015-0000 16-11-127-027-0000 16-11-127-047-0000 16-11-127-047-0000 16-11-127-047-0000 16-11-129-0000 16-11-129-0000 16-11-129-0000 16-11-129-0000 16-11-129-0000 16-11-109-0000 16-11-109-0000 16-11-109-0000 | 402 N SPRINGFIELD AVE 4124 W CHICAGO AVE 346 N HARDING AVE 370 N AVERS AVE 375 N AVERS AVE 3935 W ERIE ST 3962 W ERIE ST 3960 W ERIE ST 401 N HARDING AVE 404 N SPRINGFIELD AVE 410 N SPRINGFIELD AVE 417 N HARDING AVE 436 N HAMLIN AVE 458 N HAMLIN AVE 458 N HAMLIN AVE | Owned by City - | POS-2 RS-3 C3-1 PMD 9 RS-3 RS-3 RS-3 RS-3 RS-3 RS-3 RS-3 RS-3 | 37 AUSTIN 37 HUMBOLDT PARK 37 HUMBOLDT PARK 37 WEST GARFIELD PARK 37 WEST GARFIELD PARK 37 WEST GARRIELD PARK 37 HUMBOLDT PARK | Partially Verified Unverified Verified Verified Verified Unverified | 12/1/1998 - |
| 16-11-127-048-0000 16-03-429-031-0000 16-11-300-029-0000 16-11-303-006-0000 16-11-303-006-0000 16-11-1303-006-0000 16-11-108-015-0000 16-11-108-016-0000 16-11-127-047-0000 16-11-127-047-0000 16-11-127-044-0000 16-11-129-0000 16-11-129-0000 16-11-129-00000 16-11-129-001-00000 16-11-129-001-00000 16-11-129-001-00000 16-11-129-001-00000 | 402 N SPRINGFIELD AVE 4124 W CHICAGO AVE 346 N HARDING AVE 370 N AVERS AVE 375 N AVERS AVE 3935 W ERIE ST 3962 W ERIE ST 3960 W ERIE ST 401 N HARDING AVE 404 N SPRINGFIELD AVE 410 N SPRINGFIELD AVE 417 N HARDING AVE 426 N HARDING AVE 436 N HARDING AVE 458 N HARDING AVE | Owned by City | POS-2 RS-3 C3-1 PMD 9 RS-3 RS-3 RS-3 RS-3 RS-3 RS-3 RS-3 RS-3 | 37 AUSTIN 37 HUMBOLDT PARK 37 HUMBOLDT PARK 37 WEST GARFIELD PARK 37 WEST GARFIELD PARK 37 WEST GARFIELD PARK 37 HUMBOLDT PARK | Partially Verified Unverified Unverified Verified Verified Unverified | 12/1/1998 |
| 16-11-127-048-0000 16-03-429-031-0000 16-11-300-029-0000 16-11-302-009-0000 16-11-302-009-0000 16-11-108-015-0000 16-11-108-015-0000 16-11-127-025-0000 16-11-127-025-0000 16-11-127-047-0000 16-11-127-049-0000 16-11-129-032-0000 16-11-129-0000 16-11-129-0000 16-11-129-0000 16-11-129-0000 16-11-109-0000 16-11-109-00000 16-11-109-00000 16-11-101-00000 16-11-101-00000 16-11-101-000000 | 402 N SPRINGFIELD AVE 4124 W CHICAGO AVE 336 N HARDING AVE 370 N AVERS AVE 375 N AVERS AVE 3935 W ERIE ST 3962 W ERIE ST 3960 W ERIE ST 401 N HARDING AVE 404 N SPRINGFIELD AVE 410 N SPRINGFIELD AVE 410 N SPRINGFIELD AVE 417 N HARDING AVE 436 N HAMLIN AVE 458 N HAMLIN AVE 518 N AVERS AVE 3918 W HURON ST 3910 W HURON ST | Owned by City | POS-2 RS-3 C3-1 PMD 9 RS-3 RS-3 RS-3 RS-3 RS-3 RS-3 RS-3 RS-3 | 37 AUSTIN 37 HUMBOLDT PARK 37 HUMBOLDT PARK 37 WEST GARFIELD PARK 37 WEST GARFIELD PARK 37 WEST GARFIELD PARK 37 HUMBOLDT PARK | Partially Verified Unverified Verified Verified Verified Unverified | 12/1/1998 - |
| 16-11-127-048-0000 16-03-429-031-0000 16-11-300-029-0000 16-11-302-009-0000 16-11-302-009-0000 16-11-108-015-0000 16-11-108-015-0000 16-11-127-025-0000 16-11-127-025-0000 16-11-127-047-0000 16-11-127-047-0000 16-11-127-019-0000 16-11-129-032-0000 16-11-129-024-0000 16-11-129-024-0000 16-11-120-019-0000 16-11-110-018-0000 16-11-110-018-0000 16-11-110-018-0000 16-11-110-018-0000 16-11-110-018-0000 16-11-110-018-0000 16-11-110-018-0000 16-11-110-018-0000 | 402 N SPRINGFIELD AVE 4124 W CHICAGO AVE 336 N HARDING AVE 370 N AVERS AVE 375 N AVERS AVE 3935 W ERIE ST 3962 W ERIE ST 3960 W ERIE ST 401 N HARDING AVE 404 N SPRINGFIELD AVE 410 N SPRINGFIELD AVE 410 N SPRINGFIELD AVE 417 N HARDING AVE 436 N HAMLIN AVE 436 N HAMLIN AVE 4518 N AVERS AVE 3918 W HURON ST 3910 W HURON ST 3844 W OHIO ST 3947 W ONTARIO ST | Owned by City | POS-2 RS-3 C3-1 PMD 9 RS-3 RS-3 RS-3 RS-3 RS-3 RS-3 RS-3 RS-3 | 37 AUSTIN 37 HUMBOLDT PARK 37 HUMBOLDT PARK 37 WEST GARFIELD PARK 37 WEST GARFIELD PARK 37 WEST GARFIELD PARK 37 HUMBOLDT PARK | Partially Verified Unverified Verified Verified Verified Unverified | 12/1/1998 - |
| 16-11-127-048-0000 16-03-429-031-0000 16-11-300-029-0000 16-11-303-006-0000 16-11-303-006-0000 16-11-1303-006-0000 16-11-108-015-0000 16-11-108-016-0000 16-11-127-047-0000 16-11-127-047-0000 16-11-127-044-0000 16-11-129-010-0000 16-11-129-010-0000 16-11-129-010-0000 16-11-101-041-0000 16-11-1101-041-0000 16-11-1101-041-0000 16-11-1101-041-0000 16-11-1101-0000 16-11-1101-0000 16-11-1100000 16-11-1100000 16-11-110-0000 16-11-110-0000 | 402 N SPRINGFIELD AVE 4124 W CHICAGO AVE 336 N HARDING AVE 370 N AVERS AVE 375 N AVERS AVE 375 N AVERS AVE 3935 W ERIE ST 3960 W ERIE ST 3960 W ERIE ST 401 N HARDING AVE 404 N SPRINGFIELD AVE 410 N SPRINGFIELD AVE 417 N HARDING AVE 436 N HARDING AVE 436 N HARDING AVE 451 N AVERS AVE 458 N HARMIN AVE 518 N AVERS AVE 3918 W HURON ST 3907 W ONTARIO ST 3947 W ONTARIO ST 3937 W ONTARIO ST 3937 W ONTARIO ST 3916 N HARDING AVE | Owned by City | POS-2 RS-3 C3-1 PMD 9 RS-3 RS-3 RS-3 RS-3 RS-3 RS-3 RS-3 RS-3 | 37 AUSTIN 37 HUMBOLDT PARK 37 HUMBOLDT PARK 37 WEST GARFIELD PARK 37 WEST GARFIELD PARK 37 WEST GARFIELD PARK 37 HUMBOLDT PARK | Partially Verified Unverified Unverified Verified Unverified | 12/1/1998 |
| 16-11-127-048-0000 16-03-429-031-0000 16-11-302-009-0000 16-11-302-009-0000 16-11-302-009-0000 16-11-108-015-0000 16-11-108-015-0000 16-11-127-025-0000 16-11-127-025-0000 16-11-127-044-0000 16-11-127-019-0000 16-11-127-019-0000 16-11-129-032-0000 16-11-129-032-0000 16-11-129-032-0000 16-11-101-038-0000 16-11-1101-041-0000 16-11-110-010-0000 16-11-110-010-0000 16-11-110-015-0000 16-03-202-014-0000 16-03-202-014-0000 | 402 N SPRINGFIELD AVE 4124 W CHICAGO AVE 336 N HARDING AVE 370 N AVERS AVE 375 N AVERS AVE 3935 W ERIE ST 3962 W ERIE ST 3960 W ERIE ST 401 N HARDING AVE 404 N SPRINGFIELD AVE 410 N SPRINGFIELD AVE 417 N HARDING AVE 436 N HAMLIN AVE 451 N AVERS AVE 458 N HAMLIN AVE 518 N AVERS AVE 3918 W HURON ST 3910 W HURON ST 3947 W ONTARIO ST 3937 W ONTARIO ST | Owned by City | POS-2 RS-3 C3-1 PMD 9 RS-3 RS-3 RS-3 RS-3 RS-3 RS-3 RS-3 RS-3 | 37 AUSTIN 37 HUMBOLDT PARK 37 HUMBOLDT PARK 37 WEST GARFIELD PARK 37 WEST GARFIELD PARK 37 WEST GARFIELD PARK 37 HUMBOLDT PARK | Partially Verified Unverified Verified Verified Verified Unverified | 12/1/1998 - |
| 16-11-127-048-0000 16-03-429-031-0000 16-11-300-029-0000 16-11-302-009-0000 16-11-302-009-0000 16-11-302-009-0000 16-11-108-015-0000 16-11-108-015-0000 16-11-127-025-0000 16-11-127-025-0000 16-11-127-047-0000 16-11-127-019-0000 16-11-129-032-0000 16-11-129-032-0000 16-11-129-040-0000 16-11-130-032-0000 16-11-110-030000 16-11-110-030000 16-11-110-030000 16-11-110-030000 16-11-110-030000 16-11-110-030000 16-11-110-030000 16-11-110-030000 16-11-110-030000 16-11-110-030000 16-11-110-030000 16-11-110-030000 16-11-110-030000 16-11-110-030000 16-11-110-030000 16-11-110-030000 16-11-110-030000 16-11-110-030000 16-09-202-031-040000 16-09-202-031-040000 16-09-202-031-00000 16-09-202-031-00000 | 402 N SPRINGFIELD AVE 4124 W CHICAGO AVE 336 N HARDING AVE 370 N AVERS AVE 375 N AVERS AVE 3935 W ERIE ST 3962 W ERIE ST 3960 W ERIE ST 401 N HARDING AVE 404 N SPRINGFIELD AVE 410 N SPRINGFIELD AVE 410 N SPRINGFIELD AVE 410 N SPRINGFIELD AVE 417 N HARDING AVE 436 N HAMLIN AVE 436 N HAMLIN AVE 4518 N AVERS AVE 3918 W HURON ST 3910 W HURON ST 3844 W OHIO ST 3937 W ONTARIO ST 916 N HARDING AVE 5025 W CHICAGO AVE 4946 W OHIO ST | Owned by City | POS-2 RS-3 C3-1 PMD 9 RS-3 RS-3 RS-3 RS-3 RS-3 RS-3 RS-3 RS-3 | 37 AUSTIN 37 HUMBOLDT PARK 37 HUMBOLDT PARK 37 WEST GARFIELD PARK 37 WEST GARFIELD PARK 37 WEST GARFIELD PARK 38 HUMBOLDT PARK 37 HUMBOLDT PARK | Partially Verified Unverified Verified Verified Verified Unverified | 12/1/1998 |
| 16-11-127-048-0000 16-03-429-031-0000 16-11-300-029-0000 16-11-303-006-0000 16-11-303-006-0000 16-11-303-006-0000 16-11-108-015-0000 16-11-108-016-0000 16-11-127-047-0000 16-11-127-047-0000 16-11-127-044-0000 16-11-129-0000 16-11-129-0000 16-11-129-00000 16-11-120-010-0000 16-11-101-010-0000 16-11-101-010-0000 16-11-1101-010-0000 16-11-1101-010-0000 16-11-1101-010-0000 16-11-1101-0000 16-11-1101-0000 16-02-317-040-0000 16-09-302-014-0000 16-09-302-014-0000 16-09-304-008-0000 | 402 N SPRINGFIELD AVE 4124 W CHICAGO AVE 336 N HARDING AVE 370 N AVERS AVE 375 N AVERS AVE 375 N AVERS AVE 3935 W ERIE ST 3960 W ERIE ST 3960 W ERIE ST 401 N HARDING AVE 404 N SPRINGFIELD AVE 410 N SPRINGFIELD AVE 410 N SPRINGFIELD AVE 417 N HARDING AVE 436 N HAMLIN AVE 451 N AVERS AVE 458 N HAMLIN AVE 518 N AVERS AVE 3918 W HURON ST 3910 W HURON ST 3947 W ONTARIO ST 3947 W ONTARIO ST 3947 W ONTARIO ST 3955 W CHICAGO AVE 4946 W OHIO ST 344 N LOCKWOOD AVE | Owned by City | POS-2 RS-3 C3-1 PMD 9 RS-3 RS-3 RS-3 RS-3 RS-3 RS-3 RS-3 RS-3 | 37 AUSTIN 37 HUMBOLDT PARK 37 HUMBOLDT PARK 37 WEST GARFIELD PARK 38 WEST GARFIELD PARK 37 WEST GARFIELD PARK 38 HUMBOLDT PARK 38 HUMBOLDT PARK 38 HUMBOLDT PARK 39 HUMBOLDT PARK 37 HUMBOLDT PARK 37 HUMBOLDT PARK 37 HUMBOLDT PARK 38 HUMBOLDT PARK 37 AUSTIN 37 AUSTIN | Partially Verified Unverified Verified Verified Verified Unverified Verified Verified Verified | 12/1/1998 - |
| 16-11-127-048-0000 16-03-429-031-0000 16-11-302-009-0000 16-11-302-009-0000 16-11-302-009-0000 16-11-108-015-0000 16-11-108-015-0000 16-11-127-025-0000 16-11-127-025-0000 16-11-127-044-0000 16-11-127-019-0000 16-11-127-019-0000 16-11-129-010-0000 16-11-129-010-0000 16-11-120-029-0000 16-11-120-010-0000 16-11-110-010-0000 16-11-110-010-0000 16-11-110-010-0000 16-02-311-040-0000 16-09-202-014-0000 16-09-202-014-0000 16-09-202-014-0000 16-09-202-014-0000 16-09-203-004-0000 16-09-203-004-0000 16-09-203-004-0000 16-09-203-004-0000 16-09-203-004-0000 16-09-203-004-0000 | 402 N SPRINGFIELD AVE 4124 W CHICAGO AVE 336 N HARDING AVE 370 N AVERS AVE 375 N AVERS AVE 3935 W ERIE ST 3962 W ERIE ST 3960 W ERIE ST 401 N HARDING AVE 404 N SPRINGFIELD AVE 410 N SPRINGFIELD AVE 417 N HARDING AVE 436 N HAMLIN AVE 436 N HAMLIN AVE 451 N AVERS AVE 458 N HAMLIN AVE 518 N AVERS AVE 3918 W HURON ST 3910 W HURON ST 3947 W ONTARIO ST 3937 W ONTARIO ST 3937 W ONTARIO ST 3937 W ONTARIO ST 3937 W ONTARIO ST 3948 W OHO ST 344 N HOCKWOOD AVE 4946 W OHO ST 344 N LOCKWOOD AVE 1000 N AVERS AVE | Owned by City | POS-2 RS-3 C3-1 PMD 9 RS-3 RS-3 RS-3 RS-3 RS-3 RS-3 RS-3 RS-3 | 37 AUSTIN 37 HUMBOLDT PARK 37 HUMBOLDT PARK 37 WEST GARFIELD PARK 38 WEST GARFIELD PARK 39 HUMBOLDT PARK 37 AUSTIN 37 AUSTIN 37 AUSTIN 37 HUMBOLDT PARK | Partially Verified Unverified Verified Verified Unverified Verified Verified Unverified | 12/1/1998 |
| 16-11-127-048-0000 16-03-429-031-0000 16-11-300-029-0000 16-11-303-006-0000 16-11-303-006-0000 16-11-303-006-0000 16-11-108-015-0000 16-11-108-016-0000 16-11-127-047-0000 16-11-127-047-0000 16-11-127-044-0000 16-11-129-0000 16-11-129-0000 16-11-129-00000 16-11-120-010-0000 16-11-101-010-0000 16-11-101-010-0000 16-11-1101-010-0000 16-11-1101-010-0000 16-11-1101-010-0000 16-11-1101-0000 16-11-1101-0000 16-02-317-040-0000 16-09-302-014-0000 16-09-302-014-0000 16-09-304-008-0000 | 402 N SPRINGFIELD AVE 4124 W CHICAGO AVE 336 N HARDING AVE 370 N AVERS AVE 375 N AVERS AVE 375 N AVERS AVE 3935 W ERIE ST 3960 W ERIE ST 3960 W ERIE ST 401 N HARDING AVE 404 N SPRINGFIELD AVE 410 N SPRINGFIELD AVE 410 N SPRINGFIELD AVE 417 N HARDING AVE 436 N HAMLIN AVE 451 N AVERS AVE 458 N HAMLIN AVE 518 N AVERS AVE 3918 W HURON ST 3910 W HURON ST 3947 W ONTARIO ST 3947 W ONTARIO ST 3947 W ONTARIO ST 3955 W CHICAGO AVE 4946 W OHIO ST 344 N LOCKWOOD AVE | Owned by City | POS-2 RS-3 C3-1 PMD 9 RS-3 RS-3 RS-3 RS-3 RS-3 RS-3 RS-3 RS-3 | 37 AUSTIN 37 HUMBOLDT PARK 37 HUMBOLDT PARK 37 WEST GARFIELD PARK 38 WEST GARFIELD PARK 37 WEST GARFIELD PARK 38 HUMBOLDT PARK 38 HUMBOLDT PARK 38 HUMBOLDT PARK 39 HUMBOLDT PARK 37 HUMBOLDT PARK 37 HUMBOLDT PARK 37 HUMBOLDT PARK 38 HUMBOLDT PARK 37 AUSTIN 37 AUSTIN | Partially Verified Unverified Verified Verified Verified Unverified Verified Verified Verified | 12/1/1998 |
| 16-11-127-048-0000 16-03-429-031-0000 16-11-300-029-0000 16-11-303-006-0000 16-11-303-006-0000 16-11-303-006-0000 16-11-108-015-0000 16-11-108-015-0000 16-11-127-025-0000 16-11-127-047-0000 16-11-127-047-0000 16-11-127-019-0000 16-11-129-032-0000 16-11-129-032-0000 16-11-129-032-0000 16-11-129-032-0000 16-11-101-038-0000 16-11-101-038-0000 16-11-110-015-0000 16-11-110-015-0000 16-09-214-025-0000 16-09-214-025-0000 16-09-214-025-0000 16-09-314-040-0000 16-09-311-040-0000 16-09-311-040-0000 16-09-311-040-0000 16-09-311-040-0000 16-09-311-040-0000 16-09-311-040-0000 16-09-311-040-0000 16-09-311-040-0000 16-09-311-040-0000 16-09-311-040-0000 | 402 N SPRINGFIELD AVE 4124 W CHICAGO AVE 336 N HARDING AVE 370 N AVERS AVE 375 N AVERS AVE 3935 W ERIE ST 3962 W ERIE ST 3966 W ERIE ST 401 N HARDING AVE 404 N SPRINGFIELD AVE 410 N SPRINGFIELD AVE 410 N SPRINGFIELD AVE 410 N SPRINGFIELD AVE 411 N HARDING AVE 436 N HAMLIN AVE 436 N HAMLIN AVE 431 N AVERS AVE 3918 W HURON ST 3947 W ONTARIO ST 3947 W ONTARIO ST 3947 W ONTARIO ST 916 N HARDING AVE 4946 W OHIO ST 344 N LOCKWOOD AVE 4946 W OHIO ST 344 N LOCKWOOD AVE 1000 N AVERS AVE | Owned by City | POS-2 RS-3 C3-1 PMD 9 RS-3 RS-3 RS-3 RS-3 RS-3 RS-3 RS-3 RS-3 | 37 AUSTIN 37 HUMBOLDT PARK 37 HUMBOLDT PARK 37 WEST GARFIELD PARK 37 WEST GARFIELD PARK 37 WEST GARFIELD PARK 37 HUMBOLDT PARK 37 WEST GARFIELD PARK 37 WEST GARFIELD PARK | Partially Verified Unverified Verified Verified Verified Unverified Verified Verified Verified Verified Verified Verified Verified | 12/1/1998 |
| 16-11-127-048-0000 16-03-429-031-0000 16-11-300-029-0000 16-11-302-009-0000 16-11-303-006-0000 16-11-303-006-0000 16-11-108-015-0000 16-11-108-016-0000 16-11-127-047-0000 16-11-127-047-0000 16-11-127-044-0000 16-11-129-032-0000 16-11-129-032-0000 16-11-129-032-0000 16-11-120-032-0000 16-11-101-038-0000 16-11-101-038-0000 16-11-101-010-0000 16-11-1101-010-0000 16-11-1101-010-0000 16-11-1101-010-0000 16-11-1101-010-0000 16-02-317-040-0000 16-02-317-040-0000 16-02-311-040-0000 16-02-311-040-0000 16-03-314-040-0000 16-03-314-040-0000 16-03-314-040-0000 16-03-314-040-0000 16-03-314-040-0000 16-03-314-040-0000 16-03-314-040-0000 16-03-314-040-0000 16-03-314-040-0000 16-11-1101-03-0000 | 402 N SPRINGFIELD AVE 4124 W CHICAGO AVE 336 N HARDING AVE 370 N AVERS AVE 375 N AVERS AVE 375 N AVERS AVE 3935 W ERIE ST 3960 W ERIE ST 3960 W ERIE ST 401 N HARDING AVE 404 N SPRINGFIELD AVE 410 N SPRINGFIELD AVE 410 N SPRINGFIELD AVE 417 N HARDING AVE 436 N HAMLIN AVE 451 N AVERS AVE 3918 W HURON ST 3910 W HURON ST 3947 W ONTARIO ST 3937 W ONTARIO ST 3937 W ONTARIO ST 916 N HARDING AVE 5025 W CHICAGO AVE 4946 W OHIO ST 344 N LOCKWOOD AVE 1000 N AVERS AVE 514 N AVERS AVE 539 N PULASKI RD | Owned by City | POS-2 RS-3 C3-1 PMD 9 RS-3 RS-3 RS-3 RS-3 RS-3 RS-3 RS-3 RS-3 | 37 AUSTIN 37 HUMBOLDT PARK 37 HUMBOLDT PARK 37 WEST GARFIELD PARK 37 WEST GARFIELD PARK 38 WEST GARFIELD PARK 39 HUMBOLDT PARK 37 HUMBOLDT PARK 37 HUMBOLDT PARK 37 HUMBOLDT PARK 38 HUMBOLDT PARK 38 HUMBOLDT PARK 37 HUMBOLDT PARK 37 HUMBOLDT PARK 38 HUMBOLDT PARK 37 HUMBOLDT PARK | Partially Verified Unverified Verified Verified Verified Unverified Verified Verified Verified Verified Verified Verified Verified Verified | 12/1/1998 |
| 16-11-127-048-0000 16-03-429-031-0000 16-11-300-29-0000 16-11-302-009-0000 16-11-303-006-0000 16-11-303-006-0000 16-11-108-015-0000 16-11-108-016-0000 16-11-108-016-0000 16-11-127-047-0000 16-11-127-047-0000 16-11-127-044-0000 16-11-129-0010000 16-11-129-0010000 16-11-129-0010000 16-11-108-018-0000 16-11-101-018-0000 16-11-101-018-0000 16-11-101-010-0000 16-11-101-010-0000 16-02-317-040-0000 16-09-210-101-0000 16-09-210-101-0000 16-09-210-101-0000 16-09-210-101-0000 16-09-210-101-0000 16-11-1101-010-0000 16-09-210-101-0000 16-09-210-101-0000 16-09-210-101-0000 16-11-1101-010-0000 16-11-1101-010-0000 16-11-1101-010-0000 16-11-1101-010-0000 16-11-1101-010-0000 16-11-1101-010-0000 16-11-1101-010-0000 16-11-1108-028-0000 16-11-1108-028-0000 16-11-1108-028-0000 16-11-110-024-0000 | 402 N SPRINGFIELD AVE 4124 W CHICAGO AVE 336 N HARDING AVE 370 N AVERS AVE 375 N AVERS AVE 3935 W ERIE ST 3962 W ERIE ST 401 N HARDING AVE 404 N SPRINGFIELD AVE 410 N SPRINGFIELD AVE 411 N HARDING AVE 436 N HARDING AVE 436 N HARDING AVE 436 N HARDING AVE 436 N HARDING AVE 458 N HARDING ST 3919 W HURON ST 3919 W HURON ST 3919 W HURON ST 3947 W ONTARIO ST 3937 W ONTARIO ST 3937 W ONTARIO ST 3948 W OHIO ST 344 N LOCKWOOD AVE 5000 N AVERS AVE 514 N AVERS AVE 514 N AVERS AVE 515 W CHICAGO AVE 4946 W OHIO ST 344 N LOCKWOOD AVE 5000 N AVERS AVE 514 N AVERS AVE 514 N AVERS AVE 519 N PULLASKI RD 337 N PULLASKI RD 337 N PULLASKI RD 3936 W ERIE ST 3950 W OHIO ST | Owned by City | POS-2 RS-3 C3-1 PMD 9 RS-3 RS-3 RS-3 RS-3 RS-3 RS-3 RS-3 RS-3 | 37 AUSTIN 37 HUMBOLDT PARK 37 HUMBOLDT PARK 37 WEST GARFIELD PARK 38 WEST GARFIELD PARK 37 WEST GARFIELD PARK 37 HUMBOLDT PARK | Partially Verified Unverified Unverified Verified Unverified Verified | 12/1/1998 |
| 16-11-127-048-0000 16-03-429-031-0000 16-11-302-009-0000 16-11-302-009-0000 16-11-302-009-0000 16-11-303-006-0000 16-11-108-015-0000 16-11-108-016-0000 16-11-127-025-0000 16-11-127-025-0000 16-11-127-025-0000 16-11-127-019-0000 16-11-129-032-0000 16-11-129-032-0000 16-11-129-032-0000 16-11-138-0000 16-11-108-018-0000 16-11-101-018-0000 16-11-101-019-0000 16-11-101-019-0000 16-11-101-019-0000 16-11-101-019-0000 16-02-311-040-0000 16-09-214-025-0000 16-09-311-040-0000 16-11-1100-01000 16-11-1100-010000 16-11-101-010000 16-09-311-040-0000 16-09-311-040-0000 16-09-311-040-0000 16-11-3100-012-0000 16-11-300-012-0000 16-11-300-012-0000 16-11-300-012-0000 16-11-300-012-0000 16-11-300-012-0000 16-11-300-013-0000 16-11-300-013-0000 16-11-300-013-0000 16-11-300-013-0000 16-11-300-013-0000 | 402 N SPRINGFIELD AVE 4124 W CHICAGO AVE 336 N HARDING AVE 370 N AVERS AVE 375 N AVERS AVE 3935 W ERIE ST 3962 W ERIE ST 3960 W ERIE ST 401 N HARDING AVE 404 N SPRINGFIELD AVE 410 N SPRINGFIELD AVE 411 N HARDING AVE 436 N HAMLIN AVE 436 N HAMLIN AVE 436 N HAMLIN AVE 451 N AVERS AVE 458 N HAMLIN AVE 518 N AVERS AVE 319 W HURON ST 3910 W HURON ST 3917 W ONTARIO ST 3937 W ONTARIO ST 3937 W ONTARIO ST 3947 W ONTARIO ST 3950 W OHIO ST 344 N AVERS AVE 339 N PULASKI RD 337 N PULASKI RD 337 N PULASKI RD 337 N PULASKI RD 3395 W ERIE ST 3950 W OHIO ST | Owned by City | POS-2 RS-3 C3-1 PMD 9 RS-3 RS-3 RS-3 RS-3 RS-3 RS-3 RS-3 RS-3 | 37 AUSTIN 37 HUMBOLDT PARK 37 HUMBOLDT PARK 37 WEST GARFIELD PARK 37 WEST GARFIELD PARK 38 WEST GARFIELD PARK 39 HUMBOLDT PARK 37 WEST GARFIELD PARK 37 HUMBOLDT PARK | Partially Verified Unverified Verified Verified Verified Unverified Verified | 12/1/1998 |
| 16-11-127-048-0000 16-03-429-031-0000 16-11-300-029-0000 16-11-303-009-0000 16-11-303-006-0000 16-11-303-006-0000 16-11-108-015-0000 16-11-108-015-0000 16-11-108-016-0000 16-11-127-025-0000 16-11-127-047-0000 16-11-127-047-0000 16-11-127-019-0000 16-11-129-032-0000 16-11-129-032-0000 16-11-129-032-0000 16-11-129-032-0000 16-11-101-038-0000 16-11-101-038-0000 16-11-101-038-0000 16-11-101-038-0000 16-09-214-025-0000 16-09-214-025-0000 16-09-214-025-0000 16-09-211-040-0000 16-11-1300-013-0000 16-11-1300-013-0000 16-11-1300-013-0000 16-11-1300-013-0000 16-11-1300-013-0000 16-11-110-028-0000 16-11-110-028-0000 16-11-110-028-0000 16-11-110-038-0000 16-11-110-038-0000 16-11-110-038-0000 16-11-110-038-0000 16-11-110-038-0000 16-11-110-038-0000 16-11-110-038-0000 | 402 N SPRINGFIELD AVE 4124 W CHICAGO AVE 336 N HARDING AVE 370 N AVERS AVE 375 N AVERS AVE 3935 W ERIE ST 3962 W ERIE ST 3960 W ERIE ST 401 N HARDING AVE 404 N SPRINGFIELD AVE 410 N SPRINGFIELD AVE 410 N SPRINGFIELD AVE 411 N HARDING AVE 436 N HAMLIN AVE 436 N HAMLIN AVE 4318 N AVERS AVE 3918 W HURON ST 3910 W HURON ST 3947 W ONTARIO ST 3947 W ONTARIO ST 916 N HARDING AVE 5025 W CHICAGO AVE 4946 W OHIO ST 344 N LOCKWOOD AVE 1000 N AVERS AVE 339 N PULASKI RD 337 N PULASKI RD | Owned by City | POS-2 RS-3 G3-1 PMD 9 RS-3 RS-3 RS-3 RS-3 RS-3 RS-3 RS-3 RS-3 | 37 AUSTIN 37 HUMBOLDT PARK 37 HUMBOLDT PARK 37 WEST GARFIELD PARK 37 WEST GARFIELD PARK 37 WEST GARFIELD PARK 37 HUMBOLDT PARK | Partially Verified Unverified Unverified Verified Unverified Verified Verified Verified Verified Verified Verified Verified Verified Verified Unverified | 12/1/1998 |
| 16-11-127-048-0000 16-03-429-031-0000 16-11-302-009-0000 16-11-302-009-0000 16-11-302-009-0000 16-11-303-006-0000 16-11-108-015-0000 16-11-108-016-0000 16-11-127-025-0000 16-11-127-025-0000 16-11-127-025-0000 16-11-127-019-0000 16-11-129-032-0000 16-11-129-032-0000 16-11-129-032-0000 16-11-138-0000 16-11-108-018-0000 16-11-101-018-0000 16-11-101-019-0000 16-11-101-019-0000 16-11-101-019-0000 16-11-101-019-0000 16-02-311-040-0000 16-09-214-025-0000 16-09-311-040-0000 16-11-1100-01000 16-11-1100-010000 16-11-101-010000 16-09-311-040-0000 16-09-311-040-0000 16-09-311-040-0000 16-11-3100-012-0000 16-11-300-012-0000 16-11-300-012-0000 16-11-300-012-0000 16-11-300-012-0000 16-11-300-012-0000 16-11-300-013-0000 16-11-300-013-0000 16-11-300-013-0000 16-11-300-013-0000 16-11-300-013-0000 | 402 N SPRINGFIELD AVE 4124 W CHICAGO AVE 336 N HARDING AVE 370 N AVERS AVE 375 N AVERS AVE 3935 W ERIE ST 3962 W ERIE ST 3960 W ERIE ST 401 N HARDING AVE 404 N SPRINGFIELD AVE 410 N SPRINGFIELD AVE 411 N HARDING AVE 436 N HAMLIN AVE 436 N HAMLIN AVE 436 N HAMLIN AVE 451 N AVERS AVE 458 N HAMLIN AVE 518 N AVERS AVE 319 W HURON ST 3910 W HURON ST 3917 W ONTARIO ST 3937 W ONTARIO ST 3937 W ONTARIO ST 3947 W ONTARIO ST 3950 W OHIO ST 344 N AVERS AVE 339 N PULASKI RD 337 N PULASKI RD 337 N PULASKI RD 337 N PULASKI RD 3395 W ERIE ST 3950 W OHIO ST | Owned by City | POS-2 RS-3 C3-1 PMD 9 RS-3 RS-3 RS-3 RS-3 RS-3 RS-3 RS-3 RS-3 | 37 AUSTIN 37 HUMBOLDT PARK 37 HUMBOLDT PARK 37 WEST GARFIELD PARK 37 WEST GARFIELD PARK 38 WEST GARFIELD PARK 39 HUMBOLDT PARK 37 WEST GARFIELD PARK 37 HUMBOLDT PARK | Partially Verified Unverified Verified Verified Verified Unverified Verified | 12/1/1998 |
| 16-11-127-048-0000 16-03-429-031-0000 16-11-302-009-0000 16-11-302-009-0000 16-11-302-009-0000 16-11-108-015-0000 16-11-108-015-0000 16-11-108-015-0000 16-11-127-025-0000 16-11-127-025-0000 16-11-127-025-0000 16-11-127-019-0000 16-11-127-019-0000 16-11-129-032-0000 16-11-129-032-0000 16-11-129-024-0000 16-11-120-029-0000 16-11-101-038-0000 16-11-101-041-0000 16-11-110-010-0000 16-11-110-105-0000 16-09-301-0000 16-09-301-0000 16-09-301-0000 16-11-101-015-0000 16-09-301-0000 16-11-101-015-0000 16-09-301-0000 16-11-101-015-0000 16-09-301-0000 16-11-101-015-0000 16-11-101-015-0000 16-11-101-015-0000 16-11-101-015-0000 16-11-101-015-0000 16-11-101-015-0000 16-11-110-015-0000 16-11-110-015-0000 16-11-110-015-0000 16-11-110-013-0000 16-11-110-013-0000 16-11-110-013-0000 16-11-110-008-0000 16-11-110-008-0000 16-11-110-008-0000 | 402 N SPRINGFIELD AVE 4124 W CHICAGO AVE 336 N HARDING AVE 370 N AVERS AVE 375 N AVERS AVE 3935 W ERIE ST 3962 W ERIE ST 3960 W ERIE ST 401 N HARDING AVE 404 N SPRINGFIELD AVE 410 N SPRINGFIELD AVE 417 N HARDING AVE 436 N HARDING AVE 436 N HARDING AVE 436 N HARDING AVE 458 N HARDING AVE 458 N HARDING ST 3919 W HURON ST 3919 W HURON ST 3947 W ONTARIO ST 3937 W ONTARIO ST 3937 W ONTARIO ST 3948 W OHIO ST 344 N LOCKWOOD AVE 1000 N AVERS AVE 514 N AVERS AVE 514 N AVERS AVE 515 W CHICAGO AVE 4946 W OHIO ST 347 N PULASKI RD 337 N PULASKI RD 336 W ERIE ST 506 N SPRINGFIELD AVE 3951 W ONTARIO ST | Owned by City | POS-2 RS-3 C3-1 PMD 9 RS-3 RS-3 RS-3 RS-3 RS-3 RS-3 RS-3 RS-3 | 37 AUSTIN 37 HUMBOLDT PARK 37 HUMBOLDT PARK 37 HUMBOLDT PARK 37 WEST GARFIELD PARK 37 WEST GARFIELD PARK 37 HUMBOLDT PARK | Partially Verified Unverified Verified Verified Unverified | 12/1/1998 |
| 16-11-127-048-0000 16-03-429-031-0000 16-11-302-009-0000 16-11-302-009-0000 16-11-302-009-0000 16-11-303-006-0000 16-11-108-015-0000 16-11-108-016-0000 16-11-127-025-0000 16-11-127-025-0000 16-11-127-044-0000 16-11-127-019-0000 16-11-127-019-0000 16-11-129-032-0000 16-11-129-032-0000 16-11-129-024-0000 16-11-129-024-0000 16-11-101-038-0000 16-11-101-041-0000 16-11-110-1041-0000 16-11-110-1041-0000 16-11-110-1041-0000 16-11-110-105-0000 16-09-202-014-0000 16-09-202-014-0000 16-09-202-014-0000 16-09-202-014-0000 16-11-100-00000 16-11-100-0000000000 | 402 N SPRINGFIELD AVE 4124 W CHICAGO AVE 336 N HARDING AVE 370 N AVERS AVE 375 N AVERS AVE 3935 W ERIE ST 3962 W ERIE ST 3960 W ERIE ST 401 N HARDING AVE 404 N SPRINGFIELD AVE 410 N SPRINGFIELD AVE 417 N HARDING AVE 436 N HARLIN AVE 436 N HARLIN AVE 4518 N AVERS AVE 3918 W HURON ST 3919 W HURON ST 3919 W HURON ST 3937 W ONTARIO ST 3937 W ONTARIO ST 3937 W ONTARIO ST 3044 N LOCKWODD AVE 1000 N AVERS AVE 514 N AVERS AVE 515 N AVERS AVE 516 N HARDING AVE 5025 W CHICAGO AVE 4946 W OHIO ST 344 N LOCKWODD AVE 1000 N AVERS AVE 514 N AVERS AVE 514 N AVERS AVE 515 N OHIO ST 3937 P PULASKI RD 3937 N PULASKI RD 3936 W ERIE ST 5950 W OHIO ST 506 N SPRINGFIELD AVE 3951 W ONTARIO ST 3951 W ONTARIO ST 3953 W OHIO ST 506 N SPRINGFIELD AVE 3951 W ONTARIO ST 507 W ERIE ST 557 N CENTRAL AVE 5224 W KINZIE ST 4856 W RACE AVE | Owned by City | POS-2 RS-3 C3-1 PMD 9 RS-3 RS-3 RS-3 RS-3 RS-3 RS-3 RS-3 RS-3 | 37 AUSTIN 37 HUMBOLDT PARK 37 HUMBOLDT PARK 37 WEST GARFIELD PARK 37 WEST GARFIELD PARK 37 WEST GARRIELD PARK 37 HUMBOLDT PARK 38 HUMBOLDT PARK 39 HUMBOLDT PARK 31 HUMBOLDT PAR | Partially Verified Unverified Unverified Verified Unverified | 12/1/1998 |
| 16-11-127-048-0000 16-03-429-031-0000 16-11-300-029-0000 16-11-302-009-0000 16-11-302-009-0000 16-11-302-009-0000 16-11-108-015-0000 16-11-108-015-0000 16-11-127-025-0000 16-11-127-025-0000 16-11-127-025-0000 16-11-127-039-0000 16-11-127-039-0000 16-11-129-032-0000 16-11-129-032-0000 16-11-129-032-0000 16-11-138-0000 16-11-103-0000 16-11-101-0000 16-11-101-0000 16-11-101-0000 16-11-101-0000 16-11-101-0000 16-11-101-0000 16-11-101-0000 16-11-101-0000 16-11-101-0000 16-11-101-0000 16-11-101-0000 16-11-101-0000 16-11-101-0000 16-11-101-0000 16-11-101-0000 16-11-101-0000 16-11-101-0000 16-11-101-0000 16-11-101-0000 16-11-101-0000 16-11-101-0000 16-11-101-0000 16-11-101-0000 16-11-101-0000 16-11-101-0000 16-11-101-0000 16-11-101-0000 16-11-101-0000 16-11-101-0000 16-11-101-0000 16-11-101-0000 16-11-101-0000 16-11-101-0000 16-11-101-0000 16-11-101-00000 16-11-101-001-0000 16-11-101-001-0000 16-10-101-00000 16-09-124-030-0000 16-09-22-031-0000 | 402 N SPRINGFIELD AVE 4124 W CHICAGO AVE 336 N HARDING AVE 370 N AVERS AVE 375 N AVERS AVE 3935 W ERIE ST 3962 W ERIE ST 3960 W ERIE ST 401 N HARDING AVE 404 N SPRINGFIELD AVE 410 N SPRINGFIELD AVE 410 N SPRINGFIELD AVE 411 N AVEN AVE 436 N HARDING AVE 436 N HARDING AVE 436 N HARDING AVE 431 N AVERS AVE 431 N AVERS AVE 431 N AVERS AVE 4310 W HURON ST 3844 W OHIO ST 3937 W ONTARIO ST 3937 W ONTARIO ST 3937 W ONTARIO ST 344 N LOCKWOOD AVE 4046 W OHIO ST 344 N LOCKWOOD AVE 514 N AVERS AVE 514 N AVERS AVE 539 N PULLASKI RD 337 N PULLASKI RD 337 N PULLASKI RD 3336 W ERIE ST 3950 W OHIO ST 606 N SPRINGFIELD AVE 3951 W ONTARIO ST 3951 W ONTARIO ST 3957 W ERIE ST 557 N CENTRAL AVE 5224 W KINZIE ST 4856 W RACE AVE 4814 W HUBBARD ST | Owned by City | POS-2 R5-3 C3-1 PMD 9 R5-3 R5-3 R5-3 R5-3 R5-3 R5-3 R5-3 R5-3 | 37 AUSTIN 37 HUMBOLDT PARK 37 HUMBOLDT PARK 37 WEST GARFIELD PARK 38 WEST GARFIELD PARK 38 WEST GARFIELD PARK 39 HUMBOLDT PARK 37 HUMBOLDT PARK 37 HUMBOLDT PARK 38 HUMBOLDT PARK 38 HUMBOLDT PARK 39 HUMBOLDT PARK 37 HUMBOLDT PARK 37 HUMBOLDT PARK 38 HUMBOLDT PARK 38 HUMBOLDT PARK 39 HUMBOLDT PARK 37 HUMBOLDT PARK 37 HUMBOLDT PARK 37 HUMBOLDT PARK 38 HUMBOLDT PARK 38 HUMBOLDT PARK 39 HUMBOLDT PARK 37 HUMBOLDT PARK 37 HUMBOLDT PARK 38 HUMBOLDT PARK 38 HUMBOLDT PARK 39 HUMBOLDT PARK 37 HUMBOLDT PARK 38 HUMBOLDT PARK 38 HUMBOLDT PARK 39 HUMBOLDT PARK 37 HUMBOLDT PARK 37 HUMBOLDT PARK 38 HUMBOLDT PARK 39 HUMBOLDT PARK 31 HUMBOLDT PAR | Partially Verified Unverified Verified Verified Verified Unverified | 12/1/1998 |
| 16-11-127-048-0000 16-03-429-031-0000 16-11-300-029-0000 16-11-303-006-0000 16-11-303-006-0000 16-11-103-015-0000 16-11-108-015-0000 16-11-108-015-0000 16-11-1108-016-0000 16-11-127-025-0000 16-11-127-047-0000 16-11-127-047-0000 16-11-127-049-0000 16-11-129-032-0000 16-11-129-032-0000 16-11-129-032-0000 16-11-129-032-0000 16-11-101-038-0000 16-11-101-038-0000 16-11-101-038-0000 16-11-101-038-0000 16-03-137-040-0000 16-03-131-040-0000 16-03-131-040-0000 16-11-1300-013-0000 16-11-1300-013-0000 16-11-1300-013-0000 16-11-1300-013-0000 16-11-1300-013-0000 16-11-110-038-0000 16-11-110-038-0000 16-11-110-038-0000 16-11-110-038-0000 16-11-110-038-0000 16-11-110-038-0000 16-11-110-038-0000 16-11-110-038-0000 16-11-110-038-0000 16-11-110-038-0000 16-11-110-038-0000 16-11-110-038-0000 16-11-110-038-0000 16-11-110-038-0000 16-11-110-038-0000 16-11-110-038-0000 16-11-110-038-0000 16-11-110-038-0000 16-11-110-038-0000 16-11-110-038-0000 16-11-110-038-0000 16-03-128-033-0000 16-03-128-033-0000 16-03-128-033-0000 16-03-128-033-0000 | 402 N SPRINGFIELD AVE 4124 W CHICAGO AVE 336 N HARDING AVE 370 N AVERS AVE 375 N AVERS AVE 3935 W ERIE ST 3962 W ERIE ST 3960 W ERIE ST 401 N HARDING AVE 404 N SPRINGFIELD AVE 410 N SPRINGFIELD AVE 410 N SPRINGFIELD AVE 411 N HARDING AVE 436 N HAMLIN AVE 436 N HAMLIN AVE 4318 N AVERS AVE 3918 W HURON ST 3910 W HURON ST 3910 W HURON ST 3947 W ONTARIO ST 916 N HARDING AVE 5025 W CHICAGO AVE 4946 W OHIO ST 344 N LOCKWOOD AVE 1000 N AVERS AVE 339 N PULASKI RD 337 W ERIE ST 3950 W OHIO ST 606 N SPRINGFIELD AVE 3951 W ONTARIO ST 3957 W ERIE ST 557 N CENTRAL AVE 5224 W KINZIE ST 4856 W RACE AVE 4814 W HUBBARD ST 3942 W CHICAGO AVE | Owned by City | POS-2 RS-3 C3-1 PMD 9 RS-3 RS-3 RS-3 RS-3 RS-3 RS-3 RS-3 RS-3 | 37 AUSTIN 37 HUMBOLDT PARK 37 HUMBOLDT PARK 37 WEST GARFIELD PARK 38 WEST GARFIELD PARK 37 WEST GARFIELD PARK 37 HUMBOLDT PARK 37 HUMBOLDT PARK 38 HUMBOLDT PARK 38 HUMBOLDT PARK 39 HUMBOLDT PARK 37 HUMBOLDT PARK 37 HUMBOLDT PARK 38 HUMBOLDT PARK 38 HUMBOLDT PARK 39 HUMBOLDT PARK 37 HUMBOLDT PARK 37 HUMBOLDT PARK 37 HUMBOLDT PARK 38 HUMBOLDT PARK 38 HUMBOLDT PARK 39 HUMBOLDT PARK 31 HUMBOLDT PARK 37 HUMBOLDT PARK 37 HUMBOLDT PARK 38 HUMBOLDT PARK 39 HUMBOLDT PARK 31 HUMBOLDT PARK 37 HUMBOLDT PARK 37 HUMBOLDT PARK 38 HUMBOLDT PARK 37 HUMBOLDT PARK | Partially Verified Unverified Unverified Verified Unverified | 12/1/1998 |
| 16-11-127-048-0000 16-03-429-031-0000 16-11-302-009-0000 16-11-302-009-0000 16-11-302-009-0000 16-11-302-009-0000 16-11-108-015-0000 16-11-108-016-0000 16-11-127-025-0000 16-11-127-025-0000 16-11-127-025-0000 16-11-127-044-0000 16-11-127-019-0000 16-11-129-032-0000 16-11-129-032-0000 16-11-129-032-0000 16-11-139-032-0000 16-11-101-041-0000 16-11-101-041-0000 16-11-101-041-0000 16-11-101-041-0000 16-11-101-041-0000 16-11-101-041-0000 16-11-101-041-0000 16-11-101-041-0000 16-11-101-041-0000 16-11-101-041-0000 16-11-101-041-0000 16-11-101-041-0000 16-11-101-041-0000 16-11-101-041-0000 16-11-101-041-0000 16-11-101-041-0000 16-11-101-041-0000 16-11-101-041-0000 16-11-101-041-0000 16-11-101-041-0000 16-11-101-041-0000 16-11-101-041-0000 16-11-101-041-0000 16-11-101-041-0000 16-11-110-041-0000 16-11-110-041-0000 16-11-110-041-0000 16-11-110-041-0000 16-11-110-041-0000 16-11-110-041-0000 16-11-110-041-0000 16-11-110-041-0000 16-11-110-041-0000 16-11-110-041-0000 16-11-110-041-0000 16-11-110-041-0000 16-11-110-041-0000 16-11-110-041-0000 16-11-110-041-0000 16-11-110-041-0000 16-11-110-041-0000 16-11-110-041-0000 16-11-110-041-0000 16-11-110-041-0000 16-11-110-041-0000 | 402 N SPRINGFIELD AVE 4124 W CHICAGO AVE 336 N HARDING AVE 375 N AVERS AVE 375 N AVERS AVE 3935 W ERIE ST 3962 W ERIE ST 3960 W ERIE ST 401 N HARDING AVE 404 N SPRINGFIELD AVE 410 N SPRINGFIELD AVE 417 N HARDING AVE 436 N HAMLIN AVE 458 N HAMLIN AVE 451 N AVERS AVE 458 N HAMLIN AVE 518 N AVERS AVE 3918 W HURON ST 3910 W HURON ST 3910 W HURON ST 3917 W ONTARIO ST 3937 W ONTARIO ST 3937 W ONTARIO ST 3947 W ONTARIO ST 3948 W OHIO ST 344 N LOCKWOOD AVE 514 N AVERS AVE 515 N AVERS AVE 514 N AVERS AVE 514 N AVERS AVE 515 N OHIO ST 516 OHIO ST 517 OHIO ST 518 OHIO ST 519 | Owned by City | POS-2 RS-3 RS-3 RS-3 RS-3 RS-3 RS-3 RS-3 RS-3 | 37 AUSTIN 37 HUMBOLDT PARK 37 HUMBOLDT PARK 37 WEST GARFIELD PARK 38 WEST GARFIELD PARK 37 WEST GARRIELD PARK 38 HUMBOLDT PARK 38 HUMBOLDT PARK 38 HUMBOLDT PARK 39 HUMBOLDT PARK 37 HUMBOLDT PARK 37 HUMBOLDT PARK 37 HUMBOLDT PARK 38 HUMBOLDT PARK 38 HUMBOLDT PARK 39 HUMBOLDT PARK 37 HUMBOLDT PARK 37 HUMBOLDT PARK 38 HUMBOLDT PARK 38 HUMBOLDT PARK 39 HUMBOLDT PARK 37 HUMBOLDT PARK 37 HUMBOLDT PARK 38 HUMBOLDT PARK 38 HUMBOLDT PARK 39 HUMBOLDT PARK 30 HUMBOLDT PARK 31 HUMBOLDT PARK 37 HUMBOLDT PARK 38 HUMBOLDT PARK 38 HUMBOLDT PARK 39 HUMBOLDT PARK 31 HUMBOLDT PARK 31 HUMBOLDT PARK 37 HUMBOLDT PARK 38 HUMBOLDT PARK 39 HUMBOLDT PARK 31 HUMBOLDT PARK | Partially Verified Unverified Unverified Verified Unverified | 12/1/1998 |
| 16-11-127-048-0000 16-03-429-031-0000 16-11-300-029-0000 16-11-303-006-0000 16-11-303-006-0000 16-11-103-015-0000 16-11-108-015-0000 16-11-108-015-0000 16-11-1108-016-0000 16-11-127-025-0000 16-11-127-047-0000 16-11-127-047-0000 16-11-127-049-0000 16-11-129-032-0000 16-11-129-032-0000 16-11-129-032-0000 16-11-129-032-0000 16-11-101-038-0000 16-11-101-038-0000 16-11-101-038-0000 16-11-101-038-0000 16-03-137-040-0000 16-03-131-040-0000 16-03-131-040-0000 16-11-1300-013-0000 16-11-1300-013-0000 16-11-1300-013-0000 16-11-1300-013-0000 16-11-1300-013-0000 16-11-110-038-0000 16-11-110-038-0000 16-11-110-038-0000 16-11-110-038-0000 16-11-110-038-0000 16-11-110-038-0000 16-11-110-038-0000 16-11-110-038-0000 16-11-110-038-0000 16-11-110-038-0000 16-11-110-038-0000 16-11-110-038-0000 16-11-110-038-0000 16-11-110-038-0000 16-11-110-038-0000 16-11-110-038-0000 16-11-110-038-0000 16-11-110-038-0000 16-11-110-038-0000 16-11-110-038-0000 16-11-110-038-0000 16-03-128-033-0000 16-03-128-033-0000 16-03-128-033-0000 16-03-128-033-0000 | 402 N SPRINGFIELD AVE 4124 W CHICAGO AVE 336 N HARDING AVE 370 N AVERS AVE 375 N AVERS AVE 3935 W ERIE ST 3962 W ERIE ST 3960 W ERIE ST 401 N HARDING AVE 404 N SPRINGFIELD AVE 410 N SPRINGFIELD AVE 410 N SPRINGFIELD AVE 411 N HARDING AVE 436 N HAMLIN AVE 436 N HAMLIN AVE 4318 N AVERS AVE 3918 W HURON ST 3910 W HURON ST 3910 W HURON ST 3947 W ONTARIO ST 916 N HARDING AVE 5025 W CHICAGO AVE 4946 W OHIO ST 344 N LOCKWOOD AVE 1000 N AVERS AVE 339 N PULASKI RD 337 W ERIE ST 3950 W OHIO ST 606 N SPRINGFIELD AVE 3951 W ONTARIO ST 3957 W ERIE ST 557 N CENTRAL AVE 5224 W KINZIE ST 4856 W RACE AVE 4814 W HUBBARD ST 3942 W CHICAGO AVE | Owned by City | POS-2 RS-3 C3-1 PMD 9 RS-3 RS-3 RS-3 RS-3 RS-3 RS-3 RS-3 RS-3 | 37 AUSTIN 37 HUMBOLDT PARK 37 HUMBOLDT PARK 37 WEST GARFIELD PARK 38 WEST GARFIELD PARK 37 WEST GARFIELD PARK 37 HUMBOLDT PARK 37 HUMBOLDT PARK 38 HUMBOLDT PARK 38 HUMBOLDT PARK 39 HUMBOLDT PARK 37 HUMBOLDT PARK 37 HUMBOLDT PARK 38 HUMBOLDT PARK 38 HUMBOLDT PARK 39 HUMBOLDT PARK 37 HUMBOLDT PARK 37 HUMBOLDT PARK 37 HUMBOLDT PARK 38 HUMBOLDT PARK 38 HUMBOLDT PARK 39 HUMBOLDT PARK 31 HUMBOLDT PARK 37 HUMBOLDT PARK 37 HUMBOLDT PARK 38 HUMBOLDT PARK 39 HUMBOLDT PARK 31 HUMBOLDT PARK 37 HUMBOLDT PARK 37 HUMBOLDT PARK 38 HUMBOLDT PARK 37 HUMBOLDT PARK | Partially Verified Unverified Unverified Verified Unverified | 12/1/1998 |
| 16-11-127-048-0000 16-03-429-031-0000 16-11-300-029-0000 16-11-302-009-0000 16-11-302-009-0000 16-11-108-015-0000 16-11-108-015-0000 16-11-108-016-0000 16-11-127-025-0000 16-11-127-025-0000 16-11-127-039-0000 16-11-127-039-0000 16-11-129-032-0000 16-11-129-032-0000 16-11-129-032-0000 16-11-129-032-0000 16-11-139-032-0000 16-11-101-038-0000 16-11-101-038-0000 16-11-101-038-0000 16-11-101-038-0000 16-11-108-018-018-018-018-018-018-018-018- | 402 N SPRINGFIELD AVE 4124 W CHICAGO AVE 336 N HARDING AVE 375 N AVERS AVE 375 N AVERS AVE 375 N AVERS AVE 3935 W ERIE ST 3962 W ERIE ST 3960 W ERIE ST 401 N HARDING AVE 404 N SPRINGFIELD AVE 410 N SPRINGFIELD AVE 410 N SPRINGFIELD AVE 410 N SPRINGFIELD AVE 417 N HARDING AVE 436 N HAMLIN AVE 436 N HAMLIN AVE 4318 N AVERS AVE 3918 W HURON ST 3919 W HURON ST 3910 W HURON ST 3910 W HURON ST 3937 W ONTARIO ST 916 N HARDING AVE 404 N OHIO ST 3937 W ONTARIO ST 916 N HARDING AVE 5025 W CHICAGO AVE 4946 W OHIO ST 344 N LOCKWOOD AVE 1000 N AVERS AVE 514 N AVERS AVE 339 N PULASKI RD 337 N PULASKI RD 337 N PULASKI RD 338 W ERIE ST 3950 W OHIO ST 606 N SPRINGFIELD AVE 3951 W ONTARIO ST 3957 W ERIE ST 557 N CENTRAL AVE 5224 W KINZIE ST 4856 W RACE AVE 4814 W HUBBARD ST 3942 W CHICAGO AVE | Owned by City | POS-2 RS-3 C3-1 PMD 9 RS-3 RS-3 RS-3 RS-3 RS-3 RS-3 RS-3 RS-3 | 37 AUSTIN 37 HUMBOLDT PARK 37 WEST GARFIELD PARK 37 WEST GARFIELD PARK 37 WEST GARFIELD PARK 37 WEST GARFIELD PARK 37 HUMBOLDT PARK 37 AUSTIN 37 AUSTIN 37 AUSTIN 37 HUMBOLDT PARK 37 HUMBOLDT PARK 37 AUSTIN 37 HUMBOLDT PARK 37 HUMBOLDT PARK 37 AUSTIN 37 HUMBOLDT PARK 37 HUMBOLDT PAR | Partially Verified Unverified Verified Verified Verified Unverified Verified Verified | 12/1/1998 |
| 16-11-127-048-0000 16-03-429-031-0000 16-11-300-029-0000 16-11-302-009-0000 16-11-302-009-0000 16-11-108-015-0000 16-11-108-015-0000 16-11-108-016-0000 16-11-127-025-0000 16-11-127-025-0000 16-11-127-035-0000 16-11-127-035-0000 16-11-129-032-0000 16-11-129-032-0000 16-11-129-032-0000 16-11-129-032-0000 16-11-139-032-0000 16-11-101-038-0000 16-11-101-038-0000 16-11-101-038-0000 16-11-101-038-0000 16-11-101-038-0000 16-11-101-038-0000 16-11-101-038-0000 16-11-101-038-0000 16-11-108-038-0000 16-11-110-038-0000 16-11-1108-038-0000 16-11-1108-038-0000 16-11-1108-038-0000 16-11-1108-038-0000 16-11-1108-038-0000 16-11-1108-038-0000 16-11-1108-038-0000 16-11-1108-038-0000 16-11-1108-038-0000 16-11-1108-038-0000 16-11-1108-038-0000 16-11-1108-038-0000 16-11-1108-038-0000 16-11-1108-038-0000 16-11-1108-038-0000 16-11-1108-038-0000 16-11-1108-038-0000 16-11-1108-038-0000 16-11-1108-038-0000 16-11-1108-038-0000 16-03-235-038-0000 16-03-235-038-0000 16-03-235-038-0000 16-03-235-038-0000 16-03-235-038-0000 16-03-235-038-0000 16-03-235-038-0000 16-03-235-038-0000 16-03-235-038-0000 16-03-235-038-0000 16-03-235-038-0000 16-03-235-038-0000 16-03-235-038-0000 16-03-235-038-0000 16-03-225-038-0000 16-03-225-038-0000 16-03-225-038-0000 16-03-225-038-0000 16-03-225-038-0000 | 402 N SPRINGFIELD AVE 4124 W CHICAGO AVE 336 N HARDING AVE 370 N AVERS AVE 375 N AVERS AVE 3935 W ERIE ST 3962 W ERIE ST 3960 W ERIE ST 401 N HARDING AVE 404 N SPRINGFIELD AVE 410 N SPRINGFIELD AVE 410 N SPRINGFIELD AVE 411 N HARDING AVE 436 N HAMLIN AVE 436 N HAMLIN AVE 431 N AVERS AVE 431 N AVERS AVE 431 N AVERS AVE 431 N AVERS AVE 431 N HARDING ST 3912 W HURON ST 3844 W OHIO ST 3937 W ONTARIO ST 916 N HARDING AVE 404 W OHIO ST 344 N LOCKWOOD AVE 4046 W OHIO ST 344 N LOCKWOOD AVE 4046 W OHIO ST 344 N LOCKWOOD AVE 514 N AVERS AVE 339 N PULASKI RD 337 N PULASKI RD 337 N PULASKI RD 337 N PULASKI RD 337 W ORTARIO ST 3957 W ERIE ST 3950 W OHIO ST 560 N SPRINGFIELD AVE 3951 W ONTARIO ST 3957 W ERIE ST 575 N CENTRAL AVE 5224 W KINZIE ST 4856 W RACE AVE 4814 W HUBBARD ST 3942 W CHICAGO AVE 4815 N LARAMIE AVE 3944 W CHICAGO AVE 4816 W CHICAGO AVE | Owned by City | POS-2 R5-3 C3-1 PMD 9 R5-3 R5-3 R5-3 R5-3 R5-3 R5-3 R5-3 R5-3 | 37 AUSTIN 37 HUMBOLDT PARK 37 WEST GARFIELD PARK 37 WEST GARFIELD PARK 37 WEST GARFIELD PARK 37 WEST GARFIELD PARK 37 HUMBOLDT PARK 38 HUMBOLDT PARK 39 HUMBOLDT PARK 31 HUMBOLDT PARK | Partially Verified Unverified Unverified Verified Unverified Verified | 12/1/1998 - 12/1/1998 - 12/1/1998 - 12/1/1998 - 12/1/1998 - 12/1/1998 - 7/17/1998 - 4/3/1998 - 5/28/2003 - 5/28/2003 - 11/14/2005 - 8/25/2014 - |
| 16-11-127-048-0000 16-03-429-031-0000 16-11-302-009-0000 16-11-302-009-0000 16-11-303-006-0000 16-11-108-015-0000 16-11-108-015-0000 16-11-127-025-0000 16-11-127-025-0000 16-11-127-025-0000 16-11-127-025-0000 16-11-127-032-0000 16-11-129-032-0000 16-11-129-032-0000 16-11-129-032-0000 16-11-129-024-0000 16-11-129-024-0000 16-11-129-024-0000 16-11-101-038-0000 16-11-101-038-0000 16-11-101-041-0000 16-11-110-105-0000 16-11-110-105-0000 16-09-202-014-0000 16-09-202-014-0000 16-09-202-014-0000 16-11-108-028-0000 16-11-108-028-0000 16-11-108-028-0000 16-11-108-028-0000 16-11-108-028-0000 16-11-108-028-0000 16-11-108-028-0000 16-11-108-028-0000 16-11-108-028-0000 16-11-108-038-0000 16-11-108-038-0000 16-11-108-038-0000 16-11-108-038-0000 16-11-108-038-0000 16-11-108-038-0000 16-11-108-038-0000 16-11-108-038-0000 16-11-108-038-0000 16-03-235-038-0000 16-03-235-038-0000 16-03-235-038-0000 16-03-235-038-0000 16-03-235-038-0000 16-03-238-038-0000 16-03-238-038-0000 16-03-238-038-0000 16-03-238-038-0000 16-03-238-038-0000 16-03-238-038-0000 16-03-238-038-0000 16-03-238-038-0000 16-03-238-038-0000 16-03-238-038-0000 16-03-238-038-0000 16-03-238-038-0000 16-03-238-038-0000 16-03-238-038-0000 16-03-238-038-0000 | 402 N SPRINGFIELD AVE 4124 W CHICAGO AVE 336 N HARDING AVE 370 N AVERS AVE 375 N AVERS AVE 375 N AVERS AVE 3935 W ERIE ST 3962 W ERIE ST 3960 W ERIE ST 401 N HARDING AVE 404 N SPRINGFIELD AVE 410 N SPRINGFIELD AVE 417 N HARDING AVE 436 N HARDING AVE 436 N HARDING AVE 436 N HARDING AVE 436 N HARDING AVE 4318 N AVERS AVE 518 N AVERS AVE 518 N AVERS AVE 518 N AVERS AVE 51910 W HURON ST 3910 W HURON ST 3917 W ONTARIO ST 3937 W ONTARIO ST 3937 W ONTARIO ST 3937 W ONTARIO ST 3937 W ONTARIO ST 344 N LOCKWOOD AVE 5025 W CHICAGO AVE 4946 W OHIO ST 344 N LOCKWOOD AVE 500 N AVERS AVE 514 N AVERS AVE 514 N AVERS AVE 539 N PULLASKI RD 337 N PULLASKI RD 336 W ERIE ST 557 N CENTRAL AVE 5224 W K HIXIE ST 4856 W RACE AVE 4814 W HUBBARD ST 3942 W CHICAGO AVE 815 N LARAMIE AVE 4314 W LARAMIE AVE 4314 N LARAMIE AVE | Owned by City | POS-2 RS-3 RS-3 RS-3 RS-3 RS-3 RS-3 RS-3 RS-3 | 37 AUSTIN 37 HUMBOLDT PARK 37 HUMBOLDT PARK 37 HUMBOLDT PARK 38 WEST GARFIELD PARK 38 WEST GARFIELD PARK 37 HUMBOLDT PARK 38 HUMBOLDT PARK 38 HUMBOLDT PARK 39 HUMBOLDT PARK 37 HUMBOLDT PARK 37 HUMBOLDT PARK 38 HUMBOLDT PARK 38 HUMBOLDT PARK 39 HUMBOLDT PARK 30 HUMBOLDT PARK 31 HUMBOLDT PARK 37 HUMBOLDT PARK 38 HUMBOLDT PARK 38 HUMBOLDT PARK 39 HUMBOLDT PARK 30 HUMBOLDT PARK 31 HUMBOLDT PARK 31 HUMBOLDT PARK 32 HUMBOLDT PARK 33 HUMBOLDT PARK 36 HUMBOLDT PARK 37 HUMBOLDT PARK 38 HUMBOLDT PARK 38 HUMBOLDT PARK 39 HUMBOLDT PARK 31 HUMBOLDT PARK 32 HUMBOLDT PARK 33 HUMBOLDT PARK 34 HUMBOLDT PARK 36 HUMBOLDT PARK 37 HUMBOLDT PARK 37 HUMBOLDT PARK 38 HUMBOLDT PARK 39 HUMBOLDT PARK 31 HUMBOLDT PARK 31 HUMBOLDT PARK 31 HUMBOLDT PARK 32 HUMBOLDT PARK 33 HUMBOLDT PARK 34 HUMBOLDT PARK 36 HUMBOLDT PARK 37 HUMBOLDT PARK 38 HUMBOLDT PARK 39 HUMBOLDT PARK 31 HUMBOLDT PARK 32 HUMBOLDT PARK 33 HUMBOLDT PARK 34 HUMBOLDT PARK 36 HUMBOLDT PARK 37 HUMBOLDT PARK 38 HUMBOLDT PARK 39 HUMBOLDT PARK 31 HUMBOLDT PARK | Partially Verified Unverified Verified Verified Verified Unverified | 12/1/1998 - 12/1/1998 - 12/1/1998 - 12/1/1998 - 12/5/2003 - 12/5/2003 - 7/17/1998 - 4/3/1998 - 4/3/1998 - 3/1/1978 - 3/1/1978 - 3/1/1978 - 11/14/2005 - 8/29/2014 - 10/9/1998 - |
| 16-11-127-048-0000 16-03-429-031-0000 16-11-302-099-0000 16-11-302-099-0000 16-11-302-099-0000 16-11-302-099-0000 16-11-108-015-0000 16-11-108-015-0000 16-11-108-016-0000 16-11-127-025-0000 16-11-127-025-0000 16-11-127-044-0000 16-11-127-019-0000 16-11-129-032-0000 16-11-129-032-0000 16-11-139-032-0000 16-11-139-032-0000 16-11-109-0000 16-11-110-019-0000 16-11-110-019-0000 16-11-110-019-0000 16-11-110-019-0000 16-11-110-019-0000 16-11-110-019-0000 16-11-110-019-0000 16-11-110-019-0000 16-11-110-019-0000 16-11-110-019-0000 16-09-214-025-0000 16-09-214-019-0000 16-09-214-019-0000 16-11-1109-019-0000 16-11-1109-019-0000 16-11-1109-019-0000 16-11-1109-019-0000 16-11-1109-019-0000 16-11-1109-019-0000 16-11-1109-019-0000 16-11-1109-019-0000 16-11-1109-019-0000 16-11-1109-019-0000 16-11-1109-019-0000 16-11-1109-019-0000 16-11-1109-019-0000 16-11-1109-019-0000 16-11-1109-019-0000 16-11-1109-019-0000 16-11-1109-019-0000 16-11-1109-019-0000 16-11-1109-019-0000 16-11-1109-019-0000 16-11-1109-019-0000 16-11-1109-019-0000 16-11-1109-019-0000 16-11-1109-019-0000 16-11-1109-019-0000 16-11-1109-019-0000 16-11-1109-019-0000 16-11-1109-019-0000 16-11-1109-019-0000 16-11-1109-00000 16-11-1109-000000 16-11-1109-000000 16-11-1109-0000000 16-11-1109-0000000 16-11-1109-00000000 16-11-1109-000000000 16-11-1109-00000000000000000000000000000 | 402 N SPRINGFIELD AVE 4124 W CHICAGO AVE 336 N HARDING AVE 370 N AVERS AVE 375 N AVERS AVE 3935 W ERIE ST 3962 W ERIE ST 3960 W ERIE ST 401 N HARDING AVE 404 N SPRINGFIELD AVE 410 N SPRINGFIELD AVE 411 N HARDING AVE 436 N HAMLIN AVE 436 N HAMLIN AVE 436 N HAMLIN AVE 451 N AVERS AVE 458 N HAMLIN AVE 518 N AVERS AVE 3918 W HURON ST 3910 W HURON ST 3910 W HURON ST 3937 W ONTARIO ST 916 N HARDING AVE 4944 W OHIO ST 344 N LOCKWOOD AVE 1000 N AVERS AVE 514 N AVERS AVE 514 N AVERS AVE 515 N OHIO ST 360 N SPRINGFIELD AVE 371 N PULASKI RD 371 N PULASKI RD 372 W OHIO ST 573 W ONTARIO ST 574 N OHIO ST 575 N CENTRAL AVE 575 N CE | Owned by City | POS-2 RS-3 CS-1 PMD 9 RS-3 RS-3 RS-3 RS-3 RS-3 RS-3 RS-3 RS-3 | 37 AUSTIN 37 HUMBOLDT PARK 37 WEST GARFIELD PARK 37 WEST GARFIELD PARK 38 WEST GARRIELD PARK 37 HUMBOLDT PARK 37 HUMBOLDT PARK 38 HUMBOLDT PARK 38 HUMBOLDT PARK 37 HUMBOLDT PARK 38 HUMBOLDT PARK 37 HUMBOLDT PARK 38 HUMBOLDT PARK 38 HUMBOLDT PARK 39 HUMBOLDT PARK 37 HUMBOLDT PARK 37 HUMBOLDT PARK 37 HUMBOLDT PARK 38 HUMBOLDT PARK 37 HUMBOLDT PARK 38 HUMBOLDT PARK 39 HUMBOLDT PARK 37 HUMBOLDT PARK 37 HUMBOLDT PARK 37 HUMBOLDT PARK 38 HUMBOLDT PARK 39 HUMBOLDT PARK 30 HUMBOLDT PARK 31 HUMBOLDT PARK 37 HUMBOLDT PARK 38 HUMBOLDT PARK 37 HUMBOLDT PARK 38 HUMBOLDT PARK 39 WEST GARFIELD PARK 37 HUMBOLDT PARK 38 WEST GARFIELD PARK 39 HUMBOLDT PARK 31 HUMBOLDT PARK 32 HUMBOLDT PARK 33 HUMBOLDT PARK 34 HUMBOLDT PARK 36 HUMBOLDT PARK 37 HUMBOLDT PARK 37 HUMBOLDT PARK 38 HUMBOLDT PARK 39 HUMBOLDT PARK 30 HUMBOLDT PARK 31 HUMBOLDT PARK 31 HUMBOLDT PARK 32 HUMBOLDT PARK 33 HUMBOLDT PARK 34 HUMBOLDT PARK 36 HUMBOLDT PARK 37 HUMBOLDT PARK 38 HUMBOLDT PARK 39 HUMBOLDT PARK 30 HUMBOLDT PARK 31 HUMBOLDT PARK 31 HUMBOLDT PARK 32 HUMBOLDT PARK 33 HUMBOLDT PARK 34 HUMBOLDT PARK 36 HUMBOLDT PARK 37 HUMBOLDT PARK 38 HUMBOLDT PARK 39 HUMBOLDT PARK 30 HUMBOLDT PARK 31 HU | Partially Verified Unverified Verified Verified Unverified Verified Verified Verified Verified Verified Verified Verified | 12/1/1998 - 12/1/1998 - 12/1/1998 - 12/1/1998 - 12/1/1998 - 12/1/1998 - 7/17/1998 - 4/3/1998 - 5/28/2003 - 5/28/2003 - 11/14/2005 - 8/25/2014 - |
| 16-11-127-048-0000 16-03-429-031-0000 16-11-300-029-0000 16-11-302-009-0000 16-11-302-009-0000 16-11-108-015-0000 16-11-108-015-0000 16-11-108-015-0000 16-11-128-015-0000 16-11-127-025-0000 16-11-127-047-0000 16-11-127-044-0000 16-11-129-001-0000 16-11-129-001-0000 16-11-129-001-0000 16-11-129-001-0000 16-11-101-038-0000 16-11-101-038-0000 16-11-101-038-0000 16-11-101-038-0000 16-11-101-038-0000 16-11-101-038-0000 16-11-101-038-0000 16-11-101-038-0000 16-11-101-038-0000 16-11-101-038-0000 16-11-108-028-0000 16-11-1108-028-0000 16-11-1108-028-0000 16-11-1108-028-0000 16-11-1108-028-0000 16-11-1108-028-0000 16-11-1108-028-0000 16-11-1108-028-0000 16-11-1108-028-0000 16-11-1108-028-0000 16-11-1108-028-0000 16-11-1108-028-0000 16-11-1108-028-0000 16-11-1108-028-0000 16-11-1108-028-0000 16-11-1108-028-0000 16-11-1108-028-0000 16-11-1108-028-0000 16-11-108-028-0000 16-11-108-028-0000 16-11-108-028-0000 16-11-108-028-0000 16-11-108-028-0000 16-11-108-028-0000 16-11-108-028-0000 16-11-108-028-0000 16-11-108-028-0000 16-11-108-028-0000 16-11-108-028-0000 16-11-108-028-0000 16-11-108-028-0000 16-11-108-028-0000 16-11-108-028-0000 16-11-108-028-0000 16-11-108-028-0000 16-11-108-028-0000 16-11-108-028-0000 16-11-108-028-0000 16-11-108-028-0000 16-11-108-028-0000 16-11-108-028-0000 16-11-108-028-0000 16-11-108-028-0000 16-11-108-028-0000 16-11-108-028-0000 16-11-108-028-0000 16-11-108-028-0000 16-11-108-028-0000 16-11-108-028-0000 16-11-108-028-0000 16-11-108-028-0000 16-11-108-028-0000 16-11-108-028-0000 16-11-108-028-0000 16-11-108-028-0000 16-11-108-028-0000 16-11-108-028-0000 16-11-108-028-0000 16-11-108-028-0000 16-11-108-028-0000 16-11-108-028-0000 16-11-108-028-0000 16-11-108-028-0000 16-11-108-028-00000 | 402 N SPRINGFIELD AVE 4124 W CHICAGO AVE 336 N HARDING AVE 375 N AVERS AVE 375 N AVERS AVE 375 N AVERS AVE 3935 W ERIE ST 3962 W ERIE ST 3960 W ERIE ST 401 N HARDING AVE 404 N SPRINGFIELD AVE 410 N SPRINGFIELD AVE 410 N SPRINGFIELD AVE 411 N HARDING AVE 436 N HAMLIN AVE 436 N HAMLIN AVE 431 N AVERS AVE 438 N HAMLIN AVE 518 N AVERS AVE 3918 W HURON ST 3918 W HURON ST 3947 W ONTARIO ST 3937 W ONTARIO ST 916 N HARDING AVE 5025 W CHICAGO AVE 4946 W OHIO ST 344 N LOCKWOODD AVE 1000 N AVERS AVE 514 N AVERS AVE 339 N PULLASKI RD 337 W ONTARIO ST 3957 W ERIE ST 3950 W OHIO ST 560 N SPRINGFIELD AVE 3951 W ONTARIO ST 3957 W ERIE ST 3950 W OHIO ST 4856 W RACE AVE 4816 W HUBBARD ST 3942 W CHICAGO AVE 4816 N HARDING ST 3942 W CHICAGO AVE 4816 N HARDING ST 3947 W ERIE ST 4856 W RACE AVE 4816 W HUBBARD ST 3942 W CHICAGO AVE 4816 N LARAMIE AVE 4816 W CORTEZ ST 1249 N LAVERGNE AVE 1815 N LARAMIE AVE 4818 W FERDINAND ST 3848 W LAKE ST | Owned by City | POS-2 RS-3 C3-1 PMD 9 RS-3 RS-3 RS-3 RS-3 RS-3 RS-3 RS-3 RS-3 | 37 AUSTIN 37 HUMBOLDT PARK 37 HUMBOLDT PARK 37 WEST GARFIELD PARK 38 WEST GARFIELD PARK 38 WEST GARFIELD PARK 39 HUMBOLDT PARK 37 HUMBOLDT PARK 37 HUMBOLDT PARK 38 HUMBOLDT PARK 38 HUMBOLDT PARK 38 HUMBOLDT PARK 39 HUMBOLDT PARK 30 HUMBOLDT PARK 31 HUMBOLDT PARK 37 HUMBOLDT PARK 38 HUMBOLDT PARK 38 HUMBOLDT PARK 39 HUMBOLDT PARK 31 HUMBOLDT PARK 32 HUMBOLDT PARK 33 HUMBOLDT PARK 34 HUMBOLDT PARK 35 HUMBOLDT PARK 36 HUMBOLDT PARK 37 HUMBOLDT PARK 38 HUMBOLDT PARK 39 HUMBOLDT PARK 31 HUMBOLDT PARK 31 HUMBOLDT PARK 31 HUMBOLDT PARK 32 HUMBOLDT PARK 33 HUMBOLDT PARK 34 HUMBOLDT PARK 35 HUMBOLDT PARK 36 HUMBOLDT PARK 37 HUMBOLDT PARK 38 HUMBOLDT PARK 39 HUMBOLDT PARK 30 HUMBOLDT PARK 31 HUMBOLDT PARK 31 HUMBOLDT PARK 32 HUMBOLDT PARK 33 HUMBOLDT PARK 34 HUMBOLDT PARK 35 HUMBOLDT PARK 36 HUMBOLDT PARK 37 HUMBOLDT PARK 38 HUMBOLDT PARK 39 HUMBOLDT PARK 30 HUMBOLDT PARK 31 HUMBOLDT PARK 32 HUMBOLDT PARK 33 HUMBOLDT PARK 34 HUMBOLDT PARK 36 HUMBOLDT PARK 37 HUMBOLDT PARK 38 HUMBOLDT PARK 38 HUMBOLDT PARK 39 HUMBOLDT PARK 30 HUMBOLDT PARK 31 HUMBOLDT PAR | Partially Verified Unverified Unverified Verified Unverified Verified | 12/1/1998 - 12/1/1998 - 12/1/1998 - 12/1/1998 - 12/5/2003 - 12/5/2003 - 7/17/1998 - 4/3/1998 - 4/3/1998 - 3/1/1978 - 3/1/1978 - 3/1/1978 - 11/14/2005 - 8/29/2014 - 10/9/1998 - |
| 16-11-127-048-0000 16-03-429-031-0000 16-13-30-0029-0000 16-11-302-009-0000 16-11-302-009-0000 16-11-303-006-0000 16-11-108-015-0000 16-11-108-016-0000 16-11-127-025-0000 16-11-127-025-0000 16-11-127-025-0000 16-11-127-019-0000 16-11-129-010-0000 16-11-129-010-0000 16-11-129-010-0000 16-11-129-010-0000 16-11-101-010-0000 16-11-101-010-0000 16-11-110-010-0000 16-11-110-010-0000 16-11-110-010-0000 16-11-110-010-0000 16-11-110-010-0000 16-11-110-010-0000 16-11-110-010-0000 16-11-110-010-0000 16-09-210-010-0000 16-09-210-010-0000 16-09-210-010-0000 16-11-110-010-0000 16-11-110-010-0000 16-11-110-010-0000 16-11-110-010-0000 16-11-110-010-0000 16-11-110-010-0000 16-11-110-010-0000 16-11-110-010-0000 16-11-110-010-0000 16-11-110-010-0000 16-11-110-010-0000 16-11-110-010-0000 16-11-110-010-0000 16-11-110-010-0000 16-11-110-010-0000 16-11-110-010-0000 16-11-110-010-0000 16-11-110-010-0000 16-11-110-010-0000 16-11-110-010-0000 16-11-110-010-0000 16-11-110-010-0000 16-11-110-010-0000 16-11-110-010-0000 16-11-110-010-0000 16-11-110-010-0000 16-11-110-010-0000 16-11-110-010-0000 16-11-110-010-0000 16-11-110-010-0000 16-11-110-010-0000 16-11-110-010-0000 16-11-110-010-0000 16-11-110-010-0000 16-11-110-010-0000 16-11-110-010-0000 16-11-110-010-0000 16-11-110-010-0000 16-11-110-010-0000 16-11-110-010-0000 16-11-110-010-0000 16-11-110-010-0000 16-11-110-010-0000 16-11-110-010-0000 16-11-110-010-0000000 16-11-110-010-00000000 16-11-110-010-0000000000 | 402 N SPRINGFIELD AVE 4124 W CHICAGO AVE 336 N HARDING AVE 370 N AVERS AVE 375 N AVERS AVE 3935 W ERIE ST 3962 W ERIE ST 3960 W ERIE ST 401 N HARDING AVE 404 N SPRINGFIELD AVE 410 N SPRINGFIELD AVE 411 N HARDING AVE 436 N HAMLIN AVE 436 N HAMLIN AVE 436 N HAMLIN AVE 451 N AVERS AVE 458 N HAMLIN AVE 518 N AVERS AVE 3918 W HURON ST 3910 W HURON ST 3910 W HURON ST 3937 W ONTARIO ST 916 N HARDING AVE 4944 W OHIO ST 344 N LOCKWOOD AVE 1000 N AVERS AVE 514 N AVERS AVE 514 N AVERS AVE 515 N OHIO ST 360 N SPRINGFIELD AVE 371 N PULASKI RD 371 N PULASKI RD 372 W OHIO ST 573 W ONTARIO ST 574 N OHIO ST 575 N CENTRAL AVE 575 N CE | Owned by City | POS-2 RS-3 CS-1 PMD 9 RS-3 RS-3 RS-3 RS-3 RS-3 RS-3 RS-3 RS-3 | 37 AUSTIN 37 HUMBOLDT PARK 37 WEST GARFIELD PARK 37 WEST GARFIELD PARK 38 WEST GARRIELD PARK 37 HUMBOLDT PARK 37 HUMBOLDT PARK 38 HUMBOLDT PARK 38 HUMBOLDT PARK 37 HUMBOLDT PARK 38 HUMBOLDT PARK 37 HUMBOLDT PARK 38 HUMBOLDT PARK 38 HUMBOLDT PARK 37 HUMBOLDT PARK 38 HUMBOLDT PARK 37 HUMBOLDT PARK 38 HUMBOLDT PARK 37 HUMBOLDT PARK 38 HUMBOLDT PARK 39 HUMBOLDT PARK 37 HUMBOLDT PARK 37 HUMBOLDT PARK 38 HUMBOLDT PARK 39 HUMBOLDT PARK 37 HUMBOLDT PARK 37 HUMBOLDT PARK 38 HUMBOLDT PARK 39 WEST GARFIELD PARK 37 HUMBOLDT PARK 38 HUMBOLDT PARK 39 HUMBOLDT PARK 30 WEST GARFIELD PARK 31 HUMBOLDT PARK 32 HUMBOLDT PARK 33 HUMBOLDT PARK 34 HUMBOLDT PARK 36 HUMBOLDT PARK 37 HUMBOLDT PARK 37 HUMBOLDT PARK 38 HUMBOLDT PARK 39 HUMBOLDT PARK 31 HUMBOLDT PARK 31 HUMBOLDT PARK 31 HUMBOLDT PARK 32 HUMBOLDT PARK 33 HUMBOLDT PARK 34 HUMBOLDT PARK 36 HUMBOLDT PARK 37 HUMBOLDT PARK 38 HUMBOLDT PARK 39 HUMBOLDT PARK 30 HUMBOLDT PARK 31 HUMBOLDT PARK 31 HUMBOLDT PARK 32 HUMBOLDT PARK 33 HUMBOLDT PARK 34 HUMBOLDT PARK 36 HUMBOLDT PARK 37 HUMBOLDT PARK 38 HUMBOLDT PARK 39 HUMBOLDT PARK 30 HUMBOLDT PARK 31 HUMBOLDT PARK 31 HUMBOLDT PARK 31 HUMBOLDT PARK 32 HUMBOLDT PARK 33 HUMBOLDT PARK 34 HUMBOLDT PARK 36 HUMBOLDT PARK 37 HUMBOLDT PARK 38 HUMBOLDT PARK 39 HUMBOLDT PARK 30 HUMBOLDT PARK 31 HU | Partially Verified Unverified Verified Verified Unverified Verified Verified Verified Verified Verified Verified Verified | 12/1/1998 - 12/1/1998 - 12/1/1998 - 12/1/1998 - 12/5/2003 - 12/5/2003 - 7/17/1998 - 4/3/1998 - 4/3/1998 - 3/1/1978 - 3/1/1978 - 3/1/1978 - 11/14/2005 - 8/29/2014 - 10/9/1998 - |
| 16-11-127-048-0000 16-03-429-031-0000 16-11-302-009-0000 16-11-302-009-0000 16-11-302-009-0000 16-11-108-015-0000 16-11-108-015-0000 16-11-108-015-0000 16-11-127-025-0000 16-11-127-025-0000 16-11-127-025-0000 16-11-127-019-0000 16-11-129-01-0000 16-11-129-01-0000 16-11-129-01-0000 16-11-129-024-0000 16-11-129-024-0000 16-11-129-024-0000 16-11-101-038-0000 16-11-101-041-0000 16-11-101-041-0000 16-11-101-041-0000 16-11-101-041-0000 16-11-101-041-0000 16-11-101-041-0000 16-11-101-041-0000 16-11-101-041-0000 16-11-101-041-0000 16-11-101-041-0000 16-11-101-041-0000 16-11-101-041-0000 16-11-101-041-0000 16-11-101-041-0000 16-11-101-041-0000 16-11-101-041-0000 16-11-101-041-0000 16-11-101-041-0000 16-11-101-041-0000 16-11-101-041-0000 16-11-101-041-0000 16-11-101-041-0000 16-11-101-041-0000 16-11-101-041-0000 16-11-101-041-0000 16-11-101-041-0000 16-11-101-041-0000 16-11-101-041-0000 16-11-101-041-0000 16-11-101-041-0000 16-11-101-041-0000 16-11-101-041-0000 16-11-101-041-0000 16-11-101-041-0000 16-11-101-041-0000 16-11-101-041-0000 16-11-101-041-0000 16-11-101-041-0000 16-11-101-041-0000 16-11-101-041-0000 16-11-101-041-0000 16-11-101-041-0000 16-11-101-041-0000 16-11-101-041-0000 16-11-101-041-0000 16-11-101-041-0000 | 402 N SPRINGFIELD AVE 4124 W CHICAGO AVE 336 N HARDING AVE 370 N AVERS AVE 375 N AVERS AVE 375 N AVERS AVE 3935 W ERIE ST 3962 W ERIE ST 3960 W ERIE ST 401 N HARDING AVE 404 N SPRINGFIELD AVE 410 N SPRINGFIELD AVE 417 N HARDING AVE 436 N HARDING AVE 436 N HARDING AVE 436 N HARDING AVE 436 N HARDING ST 3919 W HURON ST 3919 W HURON ST 3919 W HURON ST 3937 W ONTARIO ST 3937 W ONTARIO ST 3937 W ONTARIO ST 3937 W ONTARIO ST 3947 W ONTARIO ST 3948 W OHIO ST 344 N LOCKWODD AVE 1000 N AVERS AVE 514 N AVERS AVE 514 N AVERS AVE 514 N AVERS AVE 519 W OHIO ST 500 N OHIO ST 500 N AVERS AVE 514 N AVERS AVE 515 N CENTRAL RD 3937 P PULASKI RD 3937 W ONTARIO ST 3957 W CRIES ST 557 N CENTRAL AVE 3951 W ONTARIO ST 3957 W ERIE ST 557 N CENTRAL AVE 3951 W ONTARIO ST 3957 W ERIE ST 557 N CENTRAL AVE 3951 W ONTARIO ST 3952 W ERIE ST 557 N CENTRAL AVE 4316 W HURBEARD ST 3954 W CHICAGO AVE 4816 W HURBEARD ST 3942 W CHICAGO AVE 4815 N LARAMIE AVE 4316 W CORTEZ ST 1249 N LAVERG AVE 4316 W CORTEZ ST 1249 N LAVERG AVE 4318 W FERDINAND ST 3848 W LAKE ST 3860 W LAKE ST | Owned by City | POS-2 RS-3 RS-3 RS-3 RS-3 RS-3 RS-3 RS-3 RS-3 | 37 AUSTIN 37 HUMBOLDT PARK 37 HUMBOLDT PARK 37 WEST GARFIELD PARK 38 WEST GARFIELD PARK 38 WEST GARFIELD PARK 39 HUMBOLDT PARK 37 HUMBOLDT PARK 37 HUMBOLDT PARK 38 HUMBOLDT PARK 38 HUMBOLDT PARK 39 HUMBOLDT PARK 37 HUMBOLDT PARK 37 HUMBOLDT PARK 38 HUMBOLDT PARK 38 HUMBOLDT PARK 39 HUMBOLDT PARK 30 HUMBOLDT PARK 31 HUMBOLDT PARK 37 HUMBOLDT PARK 38 HUMBOLDT PARK 38 HUMBOLDT PARK 39 HUMBOLDT PARK 30 HUMBOLDT PARK 31 HUMBOLDT PARK 31 HUMBOLDT PARK 32 HUMBOLDT PARK 33 HUMBOLDT PARK 36 HUMBOLDT PARK 37 HUMBOLDT PARK 37 HUMBOLDT PARK 38 HUMBOLDT PARK 39 WEST GARFIELD PARK 30 WEST GARFIELD PARK 31 HUMBOLDT PARK 32 HUMBOLDT PARK 33 HUMBOLDT PARK 34 HUMBOLDT PARK 36 HUMBOLDT PARK 37 HUMBOLDT PARK 38 HUMBOLDT PARK 39 HUMBOLDT PARK 31 HUMBOLDT PARK 31 HUMBOLDT PARK 31 HUMBOLDT PARK 32 HUMBOLDT PARK 33 HUMBOLDT PARK 34 HUMBOLDT PARK 35 HUMBOLDT PARK 36 HUMBOLDT PARK 37 HUMBOLDT PARK 38 HUMBOLDT PARK 39 HUMBOLDT PARK 30 HUMBOLDT PARK 31 HUMBOLDT PARK 31 HUMBOLDT PARK 31 HUMBOLDT PARK 31 HUMBOLDT PARK 32 HUMBOLDT PARK 33 HUMBOLDT PARK 34 HUMBOLDT PARK 36 HUMBOLDT PARK 37 HUMBOLDT PARK 38 HUMBOLDT PARK 39 HUMBOLDT PARK 30 HUMBOLDT PARK 31 HU | Partially Verified Unverified Unverified Verified Unverified Verified Verified Verified Verified Verified Verified Verified | 12/1/1998 - 12/1/1998 - 12/1/1998 - 6/13/1987 - 12/5/2003 - 7/17/1998 - 7/17/1998 - 4/3/1998 - 3/1/1978 - 3/1/1978 - 11/14/2005 - 8/25/2014 - 10/9/1998 - 6/20/1978 - |

| | | | | | | =/+=/+000 |
|------------------------------------------|----------------------------------------------|------------------------------------|-----------------|---------------------------------------------|--------------------------------------|--------------|
| 16-11-300-027-0000 16-11-302-011-0000 | 346 N HARDING AVE 364 N AVERS AVE | Owned by City - Owned by City - | PMD 9 RS-3 | 37 WEST GARFIELD PARK 37 WEST GARFIELD PARK | Verified Unverified - | 7/17/1998 - |
| 16-11-111-024-0000 | 652 N SPRINGFIELD AVE | Owned by City - | RS-3 | 37 HUMBOLDT PARK | Unverified - | - |
| 16-11-126-021-0000 | 414 N HARDING AVE | Owned by City - | RS-3 | 37 HUMBOLDT PARK | Unverified - | - |
| 16-11-127-020-0000 | 413 N HARDING AVE | Owned by City - | RS-3 | 37 HUMBOLDT PARK | Unverified - | - |
| 16-11-126-020-0000 | 416 N HARDING AVE | Owned by City - | RS-3 | 37 HUMBOLDT PARK | Unverified - | - |
| 16-11-126-019-0000 | 418 N HARDING AVE | Owned by City - | RS-3 | 37 HUMBOLDT PARK | Unverified - | - |
| 16-11-129-035-0000 | 428 N HAMLIN AVE | Owned by City - | RT-4 | 37 HUMBOLDT PARK | Unverified - | - |
| 16-11-129-033-0000 | 432 N HAMLIN AVE | Owned by City - | RT-4 | 37 HUMBOLDT PARK | Unverified - | - |
| 16-11-119-036-0000 | 522 N SPRINGFIELD AVE | Owned by City - | RS-3 | 37 HUMBOLDT PARK | Unverified - | - |
| 16-11-112-001-0000 | 3859 W HURON ST | Owned by City - | RS-3 C1-1 | 37 HUMBOLDT PARK | Unverified - Unverified - | - |
| 16-11-101-008-0000 16-11-102-001-0000 | 3907 W CHICAGO AVE 3853 W CHICAGO AVE | Owned by City - Owned by City - | C1-1 C1-1 | 37 HUMBOLDT PARK 37 HUMBOLDT PARK | Unverified - | - |
| 16-11-112-047-0000 | 3838 W OHIO ST | Owned by City - | RS-3 | 37 HUMBOLDT PARK | Unverified - | - |
| 16-02-325-044-0000 | 815 N PULASKI RD | Owned by City - | B3-1 | 37 HUMBOLDT PARK | Unverified - | _ |
| 16-09-102-030-0000 | 5414 W HURON ST | Owned by City - | RS-3 | 37 AUSTIN | Unverified - | - |
| 16-04-414-029-0000 | 1020 N CICERO AVE | Owned by City - | C1-1 | 37 AUSTIN | Unverified - | - |
| 16-09-214-043-0000 | 650 N LAMON AVE | Owned by City - | RS-3 | 37 AUSTIN | Partially Verified - | - |
| 16-09-230-017-0000 | 4915 W HUBBARD ST | Owned by City - | RS-3 | 37 AUSTIN | Unverified - | = |
| 16-03-419-020-0000 | 4209 W WALTON ST | Owned by City - | RS-3 | 37 HUMBOLDT PARK | Unverified - | = |
| 16-09-207-020-0000 | 4846 W HURON ST | Owned by City - | RS-3 | 37 AUSTIN | Unverified - | - |
| 16-04-400-042-0000 | 5139 W DIVISION ST | Owned by City - | B3-1 | 37 AUSTIN | Unverified - | - |
| 13-33-309-009-0000 | 1830 N LATROBE AVE | Owned by City - | M1-1 | 37 AUSTIN | Unverified - | = |
| 16-09-221-008-0000 | 4837 W OHIO ST | Owned by City - | RS-3 | 37 AUSTIN | Unverified - | - |
| 16-09-230-011-0000 | 4931 W HUBBARD ST | Owned by City - | RS-3 | 37 AUSTIN | Unverified - | - |
| 16-09-216-012-0000 | 531 N LARAMIE AVE | Owned by City - | RS-3 | 37 AUSTIN | Partially Verified - | = |
| 16-09-212-002-0000 16-09-230-010-0000 | 4853 W HURON ST 4933 W HUBBARD ST | Owned by City - Owned by City - | RS-3 RS-3 | 37 AUSTIN 37 AUSTIN | Unverified - Unverified - | - |
| 16-03-312-023-0000 | 909 N CICERO AVE | Owned by City - | M1-2 | 37 AUSTIN | Partially Verified - | |
| 16-09-116-042-0000 | 546 N LOCKWOOD AVE | Owned by City - | RS-3 | 37 AUSTIN | Unverified - | _ |
| 16-09-116-046-0000 | 543 N LONG AVE | Owned by City - | RS-3 | 37 AUSTIN | Unverified - | - |
| 16-09-229-016-0000 | 4815 W FERDINAND ST | Owned by City - | RS-3 | 37 AUSTIN | Unverified - | - |
| 16-04-326-010-0000 | 822 N PINE AVE | Owned by City - | RS-3 | 37 AUSTIN | Unverified - | - |
| 16-09-221-033-0000 | 4816 W RACE AVE | Owned by City - | RS-3 | 37 AUSTIN | Unverified - | = |
| 16-09-208-006-0000 | 639 N LARAMIE AVE | Owned by City - | RS-3 | 37 AUSTIN | Unverified - | - |
| 16-09-228-006-0000 | 4943 W FERDINAND ST | Owned by City - | RS-3 | 37 AUSTIN | Unverified - | = |
| 16-09-226-017-0000 | 403 N LECLAIRE AVE | Owned by City - | RS-3 | 37 AUSTIN | Unverified - | - |
| 16-09-221-021-0000 | 4850 W RACE AVE | Owned by City - | RS-3 | 37 AUSTIN | Partially Verified - | - |
| 16-09-228-007-0000 | 4941 W FERDINAND ST | Owned by City - | RS-3 | 37 AUSTIN | Unverified - | = |
| 16-09-231-005-0000 | 4847 W HUBBARD ST | Owned by City - | RS-3 | 37 AUSTIN | Unverified - | = |
| 16-09-227-020-0000 | 438 N LAVERGNE AVE | Owned by City - | RS-3 | 37 AUSTIN | Unverified - | = |
| 16-09-302-026-0000 | 5404 W FULTON ST | Owned by City - | RS-3 | 37 AUSTIN | Partially Verified - | - |
| 16-04-421-019-0000 | 4901 W WALTON ST | Owned by City - | RS-3 | 37 AUSTIN | Unverified - | - |
| 16-09-221-032-0000 | 4820 W RACE AVE | Owned by City - | RS-3 RS-2 | 37 AUSTIN | Unverified - | = |
| 16-04-305-012-0000 16-09-230-020-0000 | 1121 N LOREL AVE 4909 W HUBBARD ST | Owned by City - Owned by City - | RS-3 | 37 AUSTIN 37 AUSTIN | Unverified - Unverified - | - |
| 16-09-231-006-0000 | 4845 W HUBBARD ST | Owned by City - | RS-3 | 37 AUSTIN | Unverified - | |
| 16-09-117-040-0000 | 554 N LARAMIE AVE | Owned by City - | RS-3 | 37 AUSTIN | Unverified - | _ |
| 16-02-309-032-0000 | 1004 N HARDING AVE | Owned by City - | RS-3 | 37 HUMBOLDT PARK | Unverified - | - |
| 16-09-230-008-0000 | 4939 W HUBBARD ST | Owned by City - | RS-3 | 37 AUSTIN | Unverified - | - |
| 16-02-326-039-0000 | 3912 W CHICAGO AVE | Owned by City - | B3-1 | 37 HUMBOLDT PARK | Unverified - | = |
| 16-09-221-020-0000 | 4852 W RACE AVE | Owned by City - | RS-3 | 37 AUSTIN | Unverified - | - |
| 16-04-313-023-0000 | 1040 N LOCKWOOD AVE | Owned by City - | RS-2 | 37 AUSTIN | Unverified - | - |
| 16-09-222-011-0000 | 4929 W RACE AVE | Owned by City - | RS-3 | 37 AUSTIN | Unverified - | - |
| 16-09-220-018-0000 | 4915 W OHIO ST | Owned by City - | RS-3 | 37 AUSTIN | Unverified - | - |
| 16-09-218-033-0000 | 526 N LAWLER AVE | Owned by City - | RS-3 | 37 AUSTIN | Unverified - | - |
| 16-02-326-008-0000 | 839 N HARDING AVE | Owned by City - | RS-3 | 37 HUMBOLDT PARK | Unverified - | = |
| 16-09-301-008-0000 | 323 N PINE AVE | Owned by City - | RS-3 | 37 AUSTIN | Unverified - | - |
| 16-09-221-026-0000 | 4836 W RACE AVE | Owned by City - | RS-3 | 37 AUSTIN | Partially Verified - | - |
| 16-04-400-008-0000 | 5137 W DIVISION ST | Owned by City - Owned by City - | B3-1 | 37 AUSTIN | Unverified - Unverified - | - |
| 16-03-430-028-0000 16-09-207-023-0000 | 824 N KEYSTONE AVE 4838 W HURON ST | Owned by City - | RS-3 RS-3 | 37 HUMBOLDT PARK 37 AUSTIN | Unverified - | = |
| 16-09-119-015-0000 | 5324 W FERDINAND ST | Owned by City - | RS-3 | 37 AUSTIN | Unverified - | _ |
| 16-04-325-002-0000 | 5467 W IOWA ST | Owned by City - | RS-2 | 37 AUSTIN | Unverified - | = |
| 16-04-428-008-0000 | 4839 W IOWA ST | Owned by City - | RS-3 | 37 AUSTIN | Unverified - | - |
| 16-02-310-001-0000 | 1055 N HARDING AVE | Owned by City - | RS-3 | 37 HUMBOLDT PARK | Partially Verified - | - |
| 16-04-130-043-0000 | 5400 W DIVISION ST | Owned by City - | B3-1 | 37 AUSTIN | Unverified - | - |
| 16-09-222-023-0000 | 4954 W FERDINAND ST | Owned by City - | RS-3 | 37 AUSTIN | Unverified - | - |
| 16-09-113-023-0000 | 646 N LARAMIE AVE | Owned by City - | RS-3 | 37 AUSTIN | Unverified - | - |
| 16-09-120-019-0000 | 5248 W FERDINAND ST | Owned by City - | RS-3 | 37 AUSTIN | Unverified - | - |
| 16-09-216-014-0000 | 527 N LARAMIE AVE | Owned by City - | RS-3 | 37 AUSTIN | Unverified - | = |
| 16-04-422-033-0000 | 4818 W IOWA ST | Owned by City - | RS-3 | 37 AUSTIN | Partially Verified - | |
| 13-18-409-081-0000 13-18-409-006-0000 | 4015 N OAK PARK AVE 6610 W IRVING PARK RD | Owned by City - | PD 1390 C2-1 | 38 DUNNING 38 DUNNING | Partially Verified Unverified - | 11/14/2008 - |
| | | Owned by City - Owned by City Y | | 39 NORTH PARK | | - |
| 13-02-300-010-8001 13-11-403-058-0000 | 3601 W PETERSON AVE 3411 W FOSTER AVE | Owned by City Y Owned by City - | PD 184 B1-2 | 39 NORTH PARK | Unverified - Unverified - | - |
| 13-01-311-013-0000 | 5900 N LINCOLN AVE | Owned by City - | RM-5 | 40 WEST RIDGE | Partially Verified - | - |
| 13-01-311-011-0000 | 5906 N LINCOLN AVE | Owned by City - | RM-5 | 40 WEST RIDGE | Partially Verified - | = |
| 13-01-311-010-0000 | 5910 N LINCOLN AVE | Owned by City - | RM-5 | 40 WEST RIDGE | Partially Verified - | - |
| 13-01-311-012-0000 | 5904 N LINCOLN AVE | Owned by City - | RM-5 | 40 WEST RIDGE | Partially Verified - | - |
| 17-03-229-007-0000 | 10 E CHICAGO AVE | Owned by City - | DX-12 | 42 NEAR NORTH SIDE | Unverified - | - |
| 16-16-104-023-0000 | 53 W MONROE ST | Owned by City - | PD 176 | 42 LOOP | Unverified - | = |
| 16-12-323-028-0000 | 134 W LAKE ST | Owned by City - | PD 297 | 42 LOOP | Unverified - | = |
| 16-12-323-029-0000 | 128 W LAKE ST | Owned by City - | PD 297 | 42 LOOP | Unverified - | - |
| 17-03-229-006-0000 | 10 E CHICAGO AVE | Owned by City - | DX-12 | 42 NEAR NORTH SIDE | Unverified - | = |
| 17-09-335-002-0000 | 421 W WASHINGTON ST | Owned by City - | PD PC 16 | 42 NEAR WEST SIDE | Unverified - | - |
| 17-16-226-008-0000 | 308 S WACKER DR | Owned by City - | DC-16 | 42 LOOP | Unverified - | - |
| 17-09-337-020-0000 | 2 W MADISON ST | Owned by City - | DX-16 | 42 LOOP | Partially Verified - | - |
| 20-10-119-002-0000 | 507 S WABASH AVE | Owned by City - | PD 1144 | 42 LOOP | Partially Verified - | - |
| 17-10-135-016-0000 14-33-132-031-0000 | 229 N STATE ST 2067 N LINCOLN AVE | Owned by City - | DX-16 PD 95 | 42 LOOP 43 LINCOLN PARK | Partially Verified - Unverified - | - |
| 14-33-132-031-0000 14-33-318-055-0000 | 516 W EUGENIE ST | Owned by City - Owned by City - | PD 95 RM-5 | 43 LINCOLN PARK 43 LINCOLN PARK | Partially Verified - | - |
| 14-33-318-055-0000 | 940 W ADDISON ST | Owned by City - | B3-3 | 44 LAKE VIEW | Partially Verified - | - |
| 14-20-324-024-0000 | 1501 W SCHOOL ST | Owned by City Y | RT-3.5 | 44 LAKE VIEW | Partially Verified - | |
| 14-20-323-076-0000 | 1225 W HENDERSON ST | Owned by City - | RT-3.5 | 44 LAKE VIEW | Unverified - | - |
| 13-16-106-039-0000 | 5201 W LAWRENCE AVE | Owned by City - | PD 1364 | 45 PORTAGE PARK | Unverified - | - |
| 13-09-332-001-0000 | 4837 N LIPPS AVE | Owned by City Y | B3-2 | 45 JEFFERSON PARK | Verified | 6/30/1905 - |
| 13-33-408-001-0000 | 5159 N MONITOR AVE | Owned by City - | RS-2 | 45 JEFFERSON PARK | Unverified - | - |
| 14-08-414-040-0000 | 1125 W LAWRENCE AVE | Owned by City Y | B3-5 | 46 UPTOWN | Verified | 1/10/1955 - |
| 14-08-414-039-0000 | 4819 N BROADWAY | Owned by City Y | B3-5 | 46 UPTOWN | Verified | 1/27/1954 - |
| 14-18-402-054-0000 | 4222 N RAVENSWOOD AVE | Owned by City - | RS-3 | 47 NORTH CENTER | Verified | 11/26/1996 - |
| | | | | | | |

| 14-05-322-013-0000 | 5700 N RIDGE AVE | Owned by City | - | B1-2 | 48 EDGEWATER | Unverified - | - |
|--------------------|-----------------------|---------------|---|------|----------------|----------------------|---|
| 11-30-404-024-0000 | 7500 N ASHLAND AVE | Owned by City | - | C1-3 | 49 ROGERS PARK | Unverified - | - |
| 11-32-404-004-0000 | 1045 W ALBION AVE | Owned by City | - | RS-1 | 49 ROGERS PARK | Unverified - | - |
| 11-32-404-006-0000 | 1041 W ALBION AVE | Owned by City | - | RS-1 | 49 ROGERS PARK | Unverified - | - |
| 11-31-212-009-0000 | 1721 W GREENLEAF AVE | Owned by City | Υ | RT-4 | 49 ROGERS PARK | Partially Verified - | - |
| 11-32-400-034-0000 | 1054 W COLUMBIA AVE | Owned by City | - | RT-4 | 49 ROGERS PARK | Unverified - | - |
| 11-32-404-005-0000 | 1043 W ALBION AVE | Owned by City | - | RS-1 | 49 ROGERS PARK | Unverified - | - |
| 11-32-404-007-0000 | 1039 W ALBION AVE | Owned by City | - | RS-1 | 49 ROGERS PARK | Unverified - | - |
| 11-30-205-003-0000 | 1816 W JUNEWAY TER | Owned by City | - | C2-3 | 49 ROGERS PARK | Partially Verified - | - |
| 11-32-400-016-0000 | 1049 W PRATT BLVD | Owned by City | - | RT-4 | 49 ROGERS PARK | Partially Verified - | - |
| 10-25-316-022-0000 | 7201 N KEDZIE AVE | Owned by City | - | B1-1 | 50 WEST RIDGE | Unverified - | - |
| 10-36-228-040-0000 | 2602 W PRATT BLVD | Owned by City | - | RS-3 | 50 WEST RIDGE | Unverified - | - |
| 10-36-424-033-0000 | 6435 N CALIFORNIA AVE | Owned by City | Υ | B3-2 | 50 WEST RIDGE | Unverified - | - |
| 10-36-228-041-0000 | 2600 W PRATT BLVD | Owned by City | - | RS-3 | 50 WEST RIDGE | Unverified - | - |
| 10-36-325-011-0000 | 6444 N FRANCISCO AVE | Owned by City | - | RT-4 | 50 WEST RIDGE | Unverified - | - |
| | | | | | | | |
| | | | | | | | |

| Property Identification Number | | | Building | | rd Community Area | Deed Status | Date Property Was Purchased | |
|------------------------------------------|--------------------------------------------|--------------------------------|----------|-----------------|----------------------------------------|----------------------------------|-----------------------------|---|
| 13-35-409-034-0000 17-07-222-024-0000 | 1852 N SPAULDING AVE 526 N PAULINA ST | Owned by City Owned by City | - | RS-3 RS-3 | 1 LOGAN SQUARE 1 WEST TOWN | Verified Unverified | 9/26/1994 | - |
| 13-36-408-028-0000 | 2428 W CORTLAND ST | Owned by City | Υ | RS-3 | 1 LOGAN SQUARE | Verified | 06/20/1897 | = |
| 13-36-402-010-0000 | 2637 W ARMITAGE AVE | Owned by City | - | B3-1 | 1 LOGAN SQUARE | Verified | 1/27/1976 | = |
| 13-36-428-031-0000 | 2622 W NORTH AVE | Owned by City | - | B3-2 | 1 WEST TOWN | Verified | 7/31/1981 | - |
| 17-06-222-019-0000 17-07-222-003-0000 | 1718 W ELLEN ST 535 N HERMITAGE AVE | Owned by City Owned by City | - | C1-2 C1-3 | 1 WEST TOWN 1 WEST TOWN | Unverified Verified | 2/8/2002 | - |
| 17-07-214-044-0000 | 1712 W OHIO ST | Owned by City | - | RS-3 | 1 WEST TOWN | Partially Verified | - | = |
| 14-32-317-007-0000 | 1324 W CONCORD PL | Owned by City | - | M3-3 | 2 WEST TOWN | Unverified | - | - |
| 14-33-422-054-0000 | 220 W NORTH AVE | Owned by City | - | PD 89 | 2 LINCOLN PARK | Unverified | - | = |
| 14-33-313-063-0000 | 1616 N BURLING ST 218 W NORTH AVE | Owned by City | - | RM-4.5 PD 89 | 2 LINCOLN PARK 2 LINCOLN PARK | Verified | 11/19/1982 | = |
| 14-33-422-055-0000 14-32-317-014-0000 | 1684 N THROOP ST | Owned by City Owned by City | - | M3-3 | 2 WEST TOWN | Unverified Partially Verified | 6/25/1991 | - |
| 14-32-311-008-0000 | 1685 N THROOP ST | Owned by City | - | M3-3 | 2 WEST TOWN | Partially Verified | 6/25/1991 | |
| 20-03-407-036-0000 | 4430 S VINCENNES AVE | Owned by City | - | RM-5 | 3 GRAND BOULEVARD | Unverified | - | - |
| 20-03-209-058-0000 | 4014 S VINCENNES AVE | Owned by City | - | RT-4 | 3 GRAND BOULEVARD | Unverified | - | - |
| 20-03-322-023-0000 20-03-400-017-0000 | 4636 S CALUMET AVE 417 E 43RD ST | Owned by City Owned by City | - | RM-5 B3-3 | 3 GRAND BOULEVARD 3 GRAND BOULEVARD | Unverified Unverified | - | - |
| 20-03-400-017-0000 | 435 E 43RD ST | Owned by City | - | B3-3 | 3 GRAND BOULEVARD | Verified | 3/25/1999 | - |
| 20-04-416-030-0000 | 4462 S WELLS ST | Owned by City | - | RS-3 | 3 FULLER PARK | Verified | 1/4/1972 | |
| 20-03-310-020-0000 | 4412 S CALUMET AVE | Owned by City | - | RM-5 | 3 GRAND BOULEVARD | Unverified | = | = |
| 20-03-314-019-0000 | 4512 S INDIANA AVE | Owned by City | - | RM-5 | 3 GRAND BOULEVARD | Unverified | = | = |
| 20-03-308-016-0000 20-03-302-019-0000 | 4404 S INDIANA AVE 4338 S INDIANA AVE | Owned by City Owned by City | - | RM-5 RM-5 | 3 GRAND BOULEVARD 3 GRAND BOULEVARD | Unverified Unverified | - | - |
| 20-03-303-024-0000 | 4342 S PRAIRIE AVE | Owned by City | - | RM-5 | 3 GRAND BOULEVARD | Unverified | - | - |
| 20-03-304-023-0000 | 4357 S PRAIRIE AVE | Owned by City | - | RM-5 | 3 GRAND BOULEVARD | Unverified | - | - |
| 20-03-424-001-0000 | 4635 S VINCENNES AVE | Owned by City | - | RM-5 | 3 GRAND BOULEVARD | Verified | 6/11/1974 | - |
| 20-03-418-052-0000 | 4556 S CHAMPLAIN AVE | Owned by City | - | RT-4 | 3 GRAND BOULEVARD | Unverified | Ē | = |
| 20-03-421-007-0000 17-34-322-019-0000 | 433 E 46TH ST 3831 S WABASH AVE | Owned by City Owned by City | - | RM-5 RM-5 | 3 GRAND BOULEVARD 3 DOUGLAS | Unverified Verified | 5/23/2006 | - |
| 20-03-304-003-0000 | 4309 S PRAIRIE AVE | Owned by City | - | B2-3 | 3 GRAND BOULEVARD | Verified | 3/22/1991 | |
| 20-09-219-037-0000 | 5032 S WELLS ST | Owned by City | - | B1-1 | 3 FULLER PARK | Verified | 8/11/2016 | |
| 17-34-321-026-0000 | 3812 S WABASH AVE | Owned by City | - | RM-5 | 3 DOUGLAS | Verified | 3/26/1991 | |
| 20-10-309-058-0000 20-09-219-046-0000 | 5436 S MICHIGAN AVE 240 W 51ST ST | Owned by City | - | RM-5 B1-1 | 3 WASHINGTON PARK 3 FULLER PARK | Verified Verified | 9/24/1999 5/16/2000 | |
| 20-09-219-044-0000 | 5052 S WELLS ST | Owned by City Owned by City | - | B1-1 | 3 FULLER PARK | Verified | 9/20/2000 | |
| 20-09-219-043-0000 | 5050 S WELLS ST | Owned by City | - | B1-1 | 3 FULLER PARK | Verified | 11/9/1989 | |
| 17-34-321-027-0000 | 3820 S WABASH AVE | Owned by City | - | RM-5 | 3 DOUGLAS | Verified | 3/26/1991 | |
| 20-03-109-022-0000 | 4055 S INDIANA AVE | Owned by City | - | RM-5 | 3 GRAND BOULEVARD | Verified | 5/24/1999 | |
| 20-10-311-008-0000 20-03-304-008-0000 | 5325 S INDIANA AVE 4319 S PRAIRIE AVE | Owned by City Owned by City | - | RM-5 RM-5 | 3 WASHINGTON PARK 3 GRAND BOULEVARD | Verified Verified | 1/17/2001 3/24/1982 | |
| 20-04-223-006-0000 | 4145 S WELLS ST | Owned by City | - | RS-3 | 3 FULLER PARK | Verified | 6/4/2004 | |
| 20-03-304-024-0000 | 321 E 43RD ST | Owned by City | - | RM-5 | 3 GRAND BOULEVARD | Verified | 3/19/1991 | |
| 20-10-303-023-0000 | 5252 S INDIANA AVE | Owned by City | - | RM-5 | 3 WASHINGTON PARK | Verified | 2/23/1998 | |
| 17-34-326-010-0000 | 3823 S GILES AVE | Owned by City | - | RM-5 | 3 DOUGLAS | Partially Verified | 10/20/1970 | - |
| 20-16-206-015-0000 20-16-207-025-0000 | 5529 S PERRY AVE 5613 S LAFAYETTE AVE | Owned by City Owned by City | - | RS-3 RS-3 | 3 WASHINGTON PARK 3 WASHINGTON PARK | Unverified Unverified | - | - |
| 20-16-207-037-0000 | 5645 S LAFAYETTE AVE | Owned by City | - | RS-3 | 3 WASHINGTON PARK | Unverified | - | - |
| 20-16-207-039-0000 | 5651 S LAFAYETTE AVE | Owned by City | - | RS-3 | 3 WASHINGTON PARK | Unverified | - | - |
| 20-16-207-041-0000 | 5657 S LAFAYETTE AVE | Owned by City | - | RS-3 | 3 WASHINGTON PARK | Unverified | - | - |
| 17-34-120-039-0000 | 3447 S INDIANA AVE | Owned by City | - | RS-3 | 3 DOUGLAS | Unverified | - | - |
| 20-04-407-043-0000 17-34-323-011-0000 | 4345 S SHIELDS AVE 3767 S MICHIGAN AVE | Owned by City Owned by City | - | RS-3 C1-3 | 3 FULLER PARK 3 DOUGLAS | Unverified Unverified | - | - |
| 20-03-407-016-0000 | 444 E 45TH ST | Owned by City | - | RM-5 | 3 GRAND BOULEVARD | Unverified | - | - |
| 17-34-309-050-0000 | 3663 S INDIANA AVE | Owned by City | - | RM-5 | 3 DOUGLAS | Unverified | - | - |
| 20-09-201-046-0000 | 4728 S PRINCETON AVE | Owned by City | - | RS-3 | 3 FULLER PARK | Unverified | - | - |
| 20-09-201-068-0000 | 4816 S PRINCETON AVE | Owned by City | - | RS-3 | 3 FULLER PARK | Unverified Unverified | = | - |
| 20-10-116-001-0000 20-10-116-017-0000 | 4901 S PRAIRIE AVE 4959 S PRAIRIE AVE | Owned by City Owned by City | - | RM-5 RM-5 | 3 GRAND BOULEVARD 3 GRAND BOULEVARD | Unverified | - | - |
| 20-10-121-032-0000 | 5042 S PRAIRIE AVE | Owned by City | - | C2-3 | 3 GRAND BOULEVARD | Verified | 1/30/1997 | = |
| 20-10-122-012-0000 | 5010 S CALUMET AVE | Owned by City | - | RM-5 | 3 GRAND BOULEVARD | Unverified | - | = |
| 20-10-310-006-0000 | 5323 S MICHIGAN AVE | Owned by City | - | RM-5 | 3 WASHINGTON PARK | Unverified | = | = |
| 20-09-212-014-0000 | 4903 S PRINCETON AVE 5035 S SHIELDS AVE | Owned by City | - | RS-3 | 3 FULLER PARK | Unverified | - | = |
| 20-09-218-015-0000 20-09-218-029-0000 | 5022 S PRINCETON AVE | Owned by City Owned by City | - | RS-3 RS-3 | 3 FULLER PARK 3 FULLER PARK | Unverified Unverified | - | - |
| 20-09-218-030-0000 | 5026 S PRINCETON AVE | Owned by City | - | RS-3 | 3 FULLER PARK | Unverified | Ē | = |
| 20-09-218-035-0000 | 5036 S PRINCETON AVE | Owned by City | - | RS-3 | 3 FULLER PARK | Unverified | = | = |
| 20-09-417-042-0000 | 5312 S WELLS ST | Owned by City | - | RS-3 | 3 FULLER PARK | Unverified | = | = |
| 20-09-417-055-0000 20-10-311-035-0000 | 5352 S WELLS ST 5355 S INDIANA AVE | Owned by City Owned by City | - | RS-3 RM-5 | 3 FULLER PARK 3 WASHINGTON PARK | Unverified Unverified | - | - |
| 20-10-311-035-0000 | 5115 S WABASH AVE | Owned by City | - | RT-4 | 3 WASHINGTON PARK 3 WASHINGTON PARK | Unverified | - | - |
| 20-09-422-089-0000 | 5419 S FEDERAL ST | Owned by City | - | RS-3 | 3 WASHINGTON PARK | Unverified | - | - |
| 20-10-302-034-0000 | 5168 S INDIANA AVE | Owned by City | - | RM-5 | 3 WASHINGTON PARK | Unverified | - | - |
| 20-10-303-018-0000 | 5232 S INDIANA AVE | Owned by City | - | RM-5 | 3 WASHINGTON PARK | Unverified | - | - |
| 20-10-315-001-0000 20-10-304-014-0000 | 5401 S PRAIRIE AVE 5118 S PRAIRIE AVE | Owned by City Owned by City | - | RS-3 B3-3 | 3 WASHINGTON PARK 3 WASHINGTON PARK | Unverified Unverified | - | - |
| 20-10-304-029-0000 | 5229 S INDIANA AVE | Owned by City | - | RM-5 | 3 WASHINGTON PARK | Unverified | - | - |
| 20-10-304-040-0000 | 5214 S PRAIRIE AVE | Owned by City | - | RM-5 | 3 WASHINGTON PARK | Unverified | - | - |
| 20-10-305-023-0000 | 5156 S CALUMET AVE | Owned by City | - | RM-5 | 3 WASHINGTON PARK | Unverified | - | - |
| 20-10-312-023-0000 20-03-322-008-0000 | 5330 S CALUMET AVE | Owned by City | - | RM-5 | 3 WASHINGTON PARK | Verified | 2/3/1975 | - |
| 20-03-322-013-0000 | 4625 S PRAIRIE AVE 4641 S PRAIRIE AVE | Owned by City Owned by City | - | RM-5 RM-5 | 3 GRAND BOULEVARD 3 GRAND BOULEVARD | Unverified Unverified | - | - |
| 20-09-202-034-0000 | 4803 S PRINCETON AVE | Owned by City | - | RS-3 | 3 FULLER PARK | Unverified | - | - |
| 20-03-422-016-0000 | 416 E 47TH ST | Owned by City | - | B3-3 | 3 GRAND BOULEVARD | Unverified | ē | = |
| 20-10-302-026-0000 | 5144 S INDIANA AVE | Owned by City | - | RM-5 | 3 WASHINGTON PARK | Verified | 8/30/2000 | |
| 20-04-205-002-0000 | 3942 S FEDERAL ST | Owned by City | - | PD 1143 | 3 GRAND BOULEVARD | Verified | 1/12/1995 | |
| 20-04-417-023-0000 20-09-219-050-0000 | 4446 S WENTWORTH AVE 234 W 51ST ST | Owned by City Owned by City | - | B3-1 B1-1 | 3 FULLER PARK 3 FULLER PARK | Verified Verified | 4/13/1998 2/5/2000 | |
| 20-09-219-038-0000 | 5036 S WELLS ST | Owned by City | - | B1-1 | 3 FULLER PARK | Verified | 8/21/1974 | |
| 20-10-122-010-0000 | 5002 S CALUMET AVE | Owned by City | - | RM-5 | 3 GRAND BOULEVARD | Verified | 4/23/1990 | |
| 20-09-218-006-0000 | 5013 S SHIELDS AVE | Owned by City | - | RS-3 | 3 FULLER PARK | Verified | 1/5/1999 | |
| 20-03-423-022-0000 | 541 E 46TH ST | Owned by City | - | RT-4 | 3 GRAND BOULEVARD | Verified | 2/3/1975 | |
| 20-04-414-011-0000 20-10-222-004-0000 | 4430 S SHIELDS AVE 419 E 50TH ST | Owned by City Owned by City | - | RS-3 RM-5 | 3 FULLER PARK 3 GRAND BOULEVARD | Verified Unverified | 10/14/1998 | - |
| 20-03-421-029-0000 | 436 E 46TH PL | Owned by City | - | RM-5 | 3 GRAND BOULEVARD | Partially Verified | - | - |
| 20-03-501-013-6001 | 201 E 40TH ST | Owned by City | - | RM-5 | 3 GRAND BOULEVARD | Verified | 9/3/1986 | - |
| 20-16-202-085-0000 | 5648 S WELLS ST | Owned by City | - | RS-3 | 3 ENGLEWOOD | Unverified | ÷ | = |
| 20-16-204-015-0000 20-16-204-053-0000 | 5613 S WENTWORTH AVE 5628 S LA SALLE ST | Owned by City Owned by City | - | B3-1 RS-3 | 3 ENGLEWOOD 3 ENGLEWOOD | Unverified Unverified | = | - |
| 20-16-204-053-0000 | 5527 S LAFAYETTE AVE | Owned by City | - | RS-3 | 3 WASHINGTON PARK | Unverified | - | - |
| | · · · · · · · · · · · · · · · · · · · | | | | | | | |

| 20-16-207-040-0000 | 5657 S LAFAYETTE AVE | Owned by City - | RS-3 | 3 WASHINGTON PARK | Unverified | - |
|--------------------------------------------------------------------------------------------------------------------------------------------------------------------------------------------------------------------------------------------------------------------------------------------------------------------------------------------------------------------------------------------------------------------------------------------------------------------------------------------------------------------------------------------------------------------------------------------------------------------------------------------------------------------------------------------------------------------------------------------------------------------------------------------------------------------------------------------------------------------------------------------------------------------------------------------------------------------------------------------------------------------------------------------------------------------------------------------------------------------------------------------------------------------------------------------------------------------------------------------------------------------------------------------------------------------------------------------------------------------------------------------------------------------------------------------------------------------------------------------------------------------------------------------------------------------------------------------------------------------------------------------------------------------------------------------------------------------------------------------------------------------------------------------------------------------------------------------------------------------------------------------------------------------------------------------------------------------------------------------------------------------------------------------------------------------------------------------------------------------------------|--------------------------------------------------------------------------------------------------------------------------------------------------------------------------------------------------------------------------------------------------------------------------------------------------------------------------------------------------------------------------------------------------------------------------------------------------------------------------------------------------------------------------------------------------------------------------------------------------------------------------------------------------------------------------------------------------------------------------------------------------------------------------------------------------------------------------------------------------------------------------------------------------------------------------------------------------------------------------------------------------------------------------------------------------------------------------------------------------------------------------------------------------------------------------------------------------------------------------------------------------------------------------------------------------------------------------------------------------------------------------------------------------------------------------------------------------------------------------------------------------------------------------------------------------------------------------------------------------------------------------------------------------------------------------------------------------------------------------------------------------------------------------------------------------------------------------------------------------------------------------------------------------------------------------------------------------------------------------------------------------------------------------------------------------------------------------------------------------------------------------------|--------------------------------------------------------------------------------------------------------------------------------------------------------------------------------------------------------------------------------------------------------------------------------------------------------------------------------------------------------------------------------------------------------------------------------------------------------------------------------------------------------------------------------------------------------------------------------------------------------------------------------------------------------------------------------------------------------------------------------------------------------------------------------------------------------------------------------------------------------------------------------------------------------------------------------------------------------------------------------------------------------------------------------------------------------------------------------------------------------------------------------------------------------------------------------------------------------------------------------------------------------------------------------------------------------------------------------------------------------------------------------------------------------------------------------------------------------------------------------------------------------------------------------------------------------------------------------------------------------------------------------------------------------------------------------------------------------------------------------------------------------------------------------------------------------------------------------------------------------------------------------------------------------------------------------------------------------------------------------------------------------------------------------------------------------------------------------------------------------------------------------|------------------------------------------------------------------------------------------------------------------------------------------------------------------------------------------------------------------------------------------------------|--------------------------------------------------------------------------------------------------------------------------------------------------------------------------------------------------------------------------------------------------------------------------------------------------------------------------------------------------------------------------------------------------------------------------------------------------------------------------------------------------------------------------------------------------------------------------------------------------------------------------------------------------------------------------------------------------------------------------------------------------------------------------------------------------------------------------------------------------------------------------------------------------------------------------------------------------------------------------------------------------------------------------------------------------------------------------------------------------------------------------------------------------------------------------------------------------------------------------------------------------------------------------------------------------------------------------------------------------------------------------------------------------------------------------------------------------------------------------------------------------------------------------------------------------------------------------------------------------------------------------------------------------------------------------------------------------------------------------------------------------------------------------------------------------------------------------------------------------------------------------------------------------------------------------------------------------------------------------------------------------------------------------------------------------------------------------------------------------------------------------------|----------------------------------------------------------------------------------------------------------------------------------------------------------------------------------------------------------------------------------------------------------------------------------------------------------------------------------------------------------------------------------------------------------------------------------------------------------------------------------------------------------------------------------------------------------------------------------------------------------------------------------------------------------------------------------------------------------------------------------------------------------------------------------------------------------------------------------------------------------------------------------------------------------------------------------------------------------------------------------------------------------------------------------------------------------------------------------------------------------------------------------------------------------------------------------------------------------------------------------------------------------------------------------------------------------------------------------------------------------------------------------------------------------------------------------------------------------------------------------------------------------------------------------------------------------------------------------------------------------------------------------------------------------------------------------------------------------------------------------------------------------------------------------------------------------------------------------------------------------------------------------------------------------------------------------------------------------------------------------------------------------------------------------------------------------------------------------------------------------------------------------------------------------------------------------------------------------------------------------------------------------------------------------------------------------------------------------------------------------------------------------------------------------------------------------------------------------------------------------|---------------------------|
| 20-03-103-038-0000 20-03-109-001-0000 | 3929 S INDIANA AVE 4005 S INDIANA AVE | Owned by City - Owned by City - | RM-5 RM-5 | 3 GRAND BOULEVARD 3 GRAND BOULEVARD | Unverified Unverified | - |
| 20-03-103-001-0000 | 433 E 42ND PL | Owned by City - | RM-5 | 3 GRAND BOULEVARD | Unverified | |
| 20-03-222-017-0000 | 437 E 42ND PL | Owned by City - | RM-5 | 3 GRAND BOULEVARD | Unverified | _ |
| 20-03-222-031-0000 | 4236 S VINCENNES AVE | Owned by City - | RM-5 | 3 GRAND BOULEVARD | Unverified | _ |
| 17-34-306-017-0000 | 19 E 36TH PL | Owned by City - | RM-5 | 3 DOUGLAS | Unverified | |
| 17-34-306-018-0000 | 21 E 36TH PL | Owned by City - | RM-5 | 3 DOUGLAS | Unverified | |
| 20-03-401-045-0000 | 4356 S FORRESTVILLE AVE | Owned by City - | RT-4 | 3 GRAND BOULEVARD | Unverified | |
| 20-09-201-015-0000 | 4723 S SHIELDS AVE | Owned by City - | RS-3 | 3 FULLER PARK | Unverified | |
| 20-09-201-051-0000 | 4742 S PRINCETON AVE | Owned by City - | RS-3 | 3 FULLER PARK | Unverified | |
| 20-10-200-013-0000 | 449 E 47TH ST | Owned by City - | B1-5 | 3 GRAND BOULEVARD | Unverified | - |
| 20-10-201-002-0000 | 4713 S VINCENNES AVE | Owned by City - | RM-5 | 3 GRAND BOULEVARD | Unverified | - |
| 20-10-202-010-0000 | 4741 S FORRESTVILLE AVE | Owned by City - | RM-5 | 3 GRAND BOULEVARD | Unverified | |
| 20-09-401-003-0000 20-09-410-015-0000 | 323 W 51ST PL 5235 S PRINCETON AVE | Owned by City - | RS-3 RS-3 | 3 FULLER PARK | Unverified | - |
| 20-09-416-022-0000 | 5403 S SHIELDS AVE | Owned by City - Owned by City - | RS-3 | 3 FULLER PARK 3 FULLER PARK | Unverified Unverified | - |
| 20-10-310-047-0000 | 5402 S INDIANA AVE | Owned by City - | RM-5 | 3 WASHINGTON PARK | Unverified | |
| 20-10-311-001-0000 | 201 E 53RD ST | Owned by City - | RM-5 | 3 WASHINGTON PARK | Unverified | |
| 20-09-218-003-0000 | 5007 S SHIELDS AVE | Owned by City - | RS-3 | 3 FULLER PARK | Unverified | _ |
| 20-09-218-016-0000 | 5037 S SHIELDS AVE | Owned by City - | RS-3 | 3 FULLER PARK | Unverified | _ |
| 20-10-110-010-0000 | 4831 S PRAIRIE AVE | Owned by City - | RM-5 | 3 GRAND BOULEVARD | Unverified | |
| 20-10-110-023-0000 | 4832 S CALUMET AVE | Owned by City - | RM-5 | 3 GRAND BOULEVARD | Unverified | |
| 20-10-100-015-0000 | 4747 S STATE ST | Owned by City - | B3-2 | 3 GRAND BOULEVARD | Unverified | |
| 20-10-302-037-0000 | 5168 S INDIANA AVE | Owned by City - | RM-5 | 3 WASHINGTON PARK | Unverified | |
| 20-10-302-039-0000 | 5111 S MICHIGAN AVE | Owned by City - | B3-3 | 3 WASHINGTON PARK | Unverified | |
| 20-10-303-014-0000 | 5222 S INDIANA AVE | Owned by City - | RM-5 | 3 WASHINGTON PARK | Unverified | - |
| 20-10-304-031-0000 | 5241 S INDIANA AVE | Owned by City - | RM-5 | 3 WASHINGTON PARK | Unverified | - |
| 20-10-304-039-0000 20-10-305-028-0000 | 5208 S PRAIRIE AVE | Owned by City - | RM-5 | 3 WASHINGTON PARK 3 WASHINGTON PARK | Unverified | |
| | 5231 S PRAIRIE AVE | Owned by City - | RM-5 RT-4 | 3 GRAND BOULEVARD | Unverified | |
| 20-10-119-003-0000 20-10-121-033-0000 | 5009 S WABASH AVE 5044 S PRAIRIE AVE | Owned by City - Owned by City - | C2-3 | 3 GRAND BOULEVARD | Partially Verified Verified | 10/7/1987 - |
| 20-03-318-009-0000 | 4649 S STATE ST | Owned by City - | C1-2 | 3 GRAND BOULEVARD | Unverified | 10///138/ |
| 20-03-209-057-0000 | 4010 S VINCENNES AVE | Owned by City - | RT-4 | 3 GRAND BOULEVARD | Unverified | |
| 20-03-122-020-0000 | 4241 S PRAIRIE AVE | Owned by City - | RM-5 | 3 GRAND BOULEVARD | Unverified | _ |
| 20-03-323-005-0000 | 4621 S CALUMET AVE | Owned by City - | RM-5 | 3 GRAND BOULEVARD | Unverified | _ |
| 20-04-205-004-0000 | 3900 S FEDERAL ST | Owned by City - | PD 1143 | 3 GRAND BOULEVARD | Verified | 7/3/1992 - |
| 20-04-222-063-0000 | 4232 S WELLS ST | Owned by City - | RS-3 | 3 FULLER PARK | Unverified | |
| 20-04-222-066-0000 | 4240 S WELLS ST | Owned by City - | RS-3 | 3 FULLER PARK | Unverified | |
| 20-16-206-074-0000 | 5622 S LAFAYETTE AVE | Owned by City - | RS-3 | 3 WASHINGTON PARK | Verified | 5/24/1990 - |
| 17-34-322-012-0000 | 3809 S WABASH AVE | Owned by City - | RM-5 | 3 DOUGLAS | Verified | 8/4/1971 - |
| 20-03-305-028-0000 | 4334 S DR MARTIN LUTHER KING JR DR | Owned by City - | RM-5 | 3 GRAND BOULEVARD | Unverified | |
| 20-03-305-033-0000 | 4346 S DR MARTIN LUTHER KING JR DR | Owned by City - | RM-5 | 3 GRAND BOULEVARD | Verified | 1/19/1994 - |
| 20-03-314-020-0000 | 4514 S INDIANA AVE | Owned by City - | RM-5 | 3 GRAND BOULEVARD | Unverified | - |
| 20-03-304-011-0000 | 4325 S PRAIRIE AVE | Owned by City - | RM-5 | 3 GRAND BOULEVARD | Unverified | |
| 17-34-310-092-0000 | 3632 S GILES AVE | Owned by City - | RM-5 | 3 DOUGLAS | Verified | 12/2/1983 - |
| 17-34-313-001-0000 | 3720 S STATE ST 5020 S WELLS ST | Owned by City - Owned by City - | PD 897 | 3 DOUGLAS 3 FULLER PARK | Verified | 10/26/2007 - |
| 20-09-219-032-0000 20-03-101-009-0000 | 3921 S WABASH AVE | Owned by City - Owned by City - | B1-1 RM-6 | 3 GRAND BOULEVARD | Verified Verified | 2/5/2002 - 12/1/1986 - |
| 20-03-304-004-0000 | 4311 S PRAIRIE AVE | | | 3 GRAND BOOLLVARD | | 7/11/1979 - |
| | | | RM-5 | 3 GRAND BOLLLEVARD | | |
| | | Owned by City - Owned by City - | RM-5 RM-5 | 3 GRAND BOULEVARD 3 GRAND BOULEVARD | Verified Partially Verified | |
| 20-03-123-018-0000 | 4247 S CALUMET AVE | Owned by City - | RM-5 | 3 GRAND BOULEVARD | Partially Verified | |
| | | Owned by City - Owned by City - | | | | |
| 20-03-123-018-0000 20-03-303-019-0000 | 4247 S CALUMET AVE 4322 S PRAIRIE AVE | Owned by City - Owned by City - Owned by City - | RM-5 RM-5 | 3 GRAND BOULEVARD 3 GRAND BOULEVARD | Partially Verified Partially Verified | |
| 20-03-123-018-0000 20-03-303-019-0000 20-16-200-018-0000 | 4247 S CALUMET AVE 4322 S PRAIRIE AVE 344 W 56TH PL | Owned by City - Owned by City - Owned by City - | RM-5 RM-5 RS-3 | 3 GRAND BOULEVARD 3 GRAND BOULEVARD 3 ENGLEWOOD | Partially Verified Partially Verified Unverified | |
| 20-03-123-018-0000 20-03-303-019-0000 20-16-200-018-0000 20-16-206-054-0000 | 4247 S CALUMET AVE 4322 S PRAIRIE AVE 344 W 56TH PL 5526 S LAFAYETTE AVE | Owned by City - Owned by City - Owned by City - Owned by City - | RM-5 RM-5 RS-3 RS-3 | 3 GRAND BOULEVARD 3 GRAND BOULEVARD 3 ENGLEWOOD 3 WASHINGTON PARK | Partially Verified Partially Verified Unverified Unverified | |
| 20-03-123-018-0000 20-03-303-019-0000 20-16-200-018-0000 20-16-206-054-0000 20-04-201-017-0000 | 4247 S CALUMET AVE 4322 S PRAIRIE AVE 344 W 56TH PL 5526 S LAFAYETTE AVE 3940 S WELLS ST | Owned by City - | RM-5 RM-5 RS-3 RS-3 RT-4 | 3 GRAND BOULEVARD 3 GRAND BOULEVARD 3 ENGLEWOOD 3 WASHINGTON PARK 3 FULLER PARK | Partially Verified Partially Verified Unverified Unverified Verified | |
| 20-03-123-018-0000 20-03-303-019-0000 20-16-200-018-0000 20-16-206-054-0000 20-04-201-017-0000 20-03-104-005-0000 20-03-407-037-0000 17-34-306-022-0000 | 4247 S CALUMET AVE 4322 S PRAIRIE AVE 344 W 56TH PL 5526 S LAFAYETTE AVE 3940 S WELLS ST 307 E PERSHING RD 4436 S VINCENNES AVE 29 E 36TH PL | Owned by City - | RM-5 RM-5 RS-3 RS-3 RT-4 B3-3 RM-5 RM-5 | 3 GRAND BOULEVARD 3 GRAND BOULEVARD 3 ENGLEWOOD 3 WASHINGTON PARK 3 FULLER PARK 3 GRAND BOULEVARD 3 GRAND BOULEVARD 3 DOUGLAS | Partially Verified Partially Verified Unverified Unverified Verified Unverified Unverified Unverified Unverified | |
| 20-03-123-018-0000 20-03-303-019-0000 20-16-200-018-0000 20-16-206-054-0000 20-04-201-017-0000 20-03-104-006-0000 20-03-407-037-0000 17-34-306-022-0000 17-34-306-033-0000 | 4247 S CALUMET AVE 4322 S PRAIRIE AVE 344 W 56TH PL 5526 S LAFAYETTE AVE 3940 S WELLS ST 307 E PERSHING RD 4436 S VINCENNES AVE 29 E 36TH PL 3656 S WABASH AVE | Owned by City | RM-5 RM-5 RS-3 RS-3 RT-4 B3-3 RM-5 RM-5 | 3 GRAND BOULEVARD 3 GRAND BOULEVARD 3 ENGLEWOOD 3 WASHINGTON PARK 3 FULLER PARK 3 GRAND BOULEVARD 3 GRAND BOULEVARD 3 DOUGLAS 3 DOUGLAS | Partially Verified Partially Verified Unverified Unverified Verified Unverified Unverified Unverified Unverified | |
| 20-03-123-018-0000 20-03-303-019-0000 20-16-200-018-0000 20-16-206-054-0000 20-04-201-017-0000 20-03-104-006-0000 20-03-407-037-0000 17-34-306-022-0000 17-34-306-033-0000 17-34-306-033-0000 | 4247 S CALUMET AVE 4322 S PRAIRIE AVE 434 W 56TH PL 5526 S LAFAYETTE AVE 3940 S WELLS ST 307 E PERSHING RD 4436 S VINCENNES AVE 29 E 36TH PL 3656 S WABASH AVE 3660 S WABASH AVE | Owned by City | RM-5 RM-5 RS-3 RS-3 RT-4 B3-3 RM-5 RM-5 | 3 GRAND BOULEVARD 3 GRAND BOULEVARD 3 ENGLEWOOD 3 WASHINGTON PARK 3 FULLER PARK 3 GRAND BOULEVARD 3 GRAND BOULEVARD 3 DOUGLAS 3 DOUGLAS 3 DOUGLAS | Partially Verified Partially Verified Unverified Verified Unverified Unverified Unverified Unverified Unverified Unverified Unverified Unverified | |
| 20-03-123-018-0000 20-03-303-019-0000 20-16-200-018-0000 20-16-206-054-0000 20-04-201-017-0000 20-03-104-006-0000 20-03-407-037-0000 17-34-306-032-0000 17-34-306-035-0000 17-34-306-035-0000 17-34-306-035-0000 | 4247 S CALUMET AVE 4322 S PRAIRIE AVE 344 W 56TH PL 5526 S LAFAYETTE AVE 3940 S WELLS ST 307 E PERSHING RD 4436 S VINCENNES AVE 29 E 36TH PL 3656 S WABASH AVE 3666 S WABASH AVE | Owned by City | RM-5 RM-5 RS-3 RS-3 RT-4 B3-3 RM-5 RM-5 RM-5 | 3 GRAND BOULEVARD 3 GRAND BOULEVARD 3 ENGLEWOOD 3 WASHINGTON PARK 3 FULLER PARK 3 GRAND BOULEVARD 3 GRAND BOULEVARD 3 DOUGLAS 3 DOUGLAS 3 DOUGLAS 3 DOUGLAS | Partially Verified Partially Verified Unverified Unverified Verified Unverified Unverified Unverified Unverified Unverified Unverified Unverified Unverified Unverified | |
| 20-03-123-018-0000 20-03-03-019-0000 20-16-200-018-0000 20-16-206-054-0000 20-04-201-017-0000 20-03-104-006-0000 20-03-407-037-0000 17-34-306-032-0000 17-34-306-033-0000 17-34-306-035-0000 17-34-306-046-0000 17-34-306-046 | 4247 S CALUMET AVE 4322 S PRAIRIE AVE 344 W 56TH PL 5256 S LAFAYETTE AVE 3940 S WELLS ST 307 E PERSHING RD 4436 S VINCENNES AVE 29 E 36TH PL 3656 S WABASH AVE 3660 S WABASH AVE 3666 S WABASH AVE 10 E 37TH ST | Owned by City | RM-5 RM-5 RS-3 RS-3 RT-4 B3-3 RM-5 RM-5 RM-5 RM-5 | 3 GRAND BOULEVARD 3 GRAND BOULEVARD 3 ENGLEWOOD 3 WASHINGTON PARK 3 FULLER PARK 3 GRAND BOULEVARD 3 GRAND BOULEVARD 3 DOUGLAS 3 DOUGLAS 3 DOUGLAS 3 DOUGLAS 3 DOUGLAS 3 DOUGLAS | Partially Verified Partially Verified Unverified Unverified Verified Unverified | |
| 20-03-123-018-0000 20-03-303-019-0000 20-16-200-018-0000 20-16-206-054-0000 20-04-201-017-0000 20-03-104-006-0000 20-03-407-037-0000 17-34-306-022-0000 17-34-306-033-0000 17-34-306-035-0000 17-34-306-045-0000 17-34-306-045-0000 17-34-309-044-0000 | 4247 S CALUMET AVE 4322 S PRAIRIE AVE 4344 W 56TH PL 5526 S LAFAYETTE AVE 3940 S WELLS ST 307 E PERSHING RD 4436 S VINCENNES AVE 29 E 36TH PL 3656 S WABASH AVE 3660 S WABASH AVE 3660 S WABASH AVE 10 E 37TH ST 3651 S INDIANA AVE | Owned by City | RM-5 RM-5 RS-3 RS-3 RT-4 B3-3 RM-5 RM-5 RM-5 RM-5 RM-5 | 3 GRAND BOULEVARD 3 GRAND BOULEVARD 3 GRAND BOULEVARD 3 WASHINGTON PARK 3 FULLER PARK 3 GRAND BOULEVARD 3 GRAND BOULEVARD 3 DOUGLAS | Partially Verified Partially Verified Unverified Unverified Verified Unverified | |
| 20-03-123-018-0000 20-03-303-019-0000 20-16-200-018-0000 20-16-206-054-0000 20-04-201-017-0000 20-03-407-037-0000 17-34-306-022-0000 17-34-306-033-0000 17-34-306-035-0000 17-34-306-039-0000 17-34-306-046-0000 17-34-306-046-0000 20-04-403-005-0000 | 4247 S CALUMET AVE 4322 S PRAIRIE AVE 344 W 56Th PL 5526 S LAFAYETTE AVE 3940 S WELLS ST 307 E PERSHING RD 4436 S VINCENNES AVE 29 E 36TH PL 3656 S WABASH AVE 3660 S WABASH AVE 3666 S WABASH AVE 10 E 37TH ST 3651 S INDIANA AVE 215 W 43RD ST | Owned by City | RM-5 RM-5 RS-3 RS-3 RT-4 B3-3 RM-5 RM-5 RM-5 RM-5 C2-3 RM-5 C2-3 RM-5 B3-1 | 3 GRAND BOULEVARD 3 GRAND BOULEVARD 3 ENGLEWOOD 3 WASHINGTON PARK 3 FULLER PARK 3 GRAND BOULEVARD 3 GRAND BOULEVARD 3 DOUGLAS | Partially Verified Partially Verified Unverified Unverified Verified Unverified | |
| 20-03-123-018-0000 20-03-03-019-0000 20-16-200-018-0000 20-16-206-054-0000 20-04-201-017-0000 20-03-104-006-0000 20-03-407-037-0000 17-34-306-032-0000 17-34-306-035-0000 17-34-306-035-0000 17-34-306-046-0000 17-34-306-046-0000 20-04-403-005-0000 20-04-403-005-0000 | 4247 S CALUMET AVE 4322 S PRAIRIE AVE 344 W 56TH PI 5526 S LAFAYETTE AVE 3940 S WELLS ST 307 E PERSHING RD 4436 S VINCENNES AVE 29 E 36TH PL 3656 S WABASH AVE 3660 S WABASH AVE 3660 S WABASH AVE 10 E 37TH ST 3651 S INDIANA AVE 215 W 43RD ST 4319 S WELLS ST | Owned by City | RM-5 RM-5 RS-3 RS-3 RT-4 B3-3 RM-5 RM-5 RM-5 RM-5 RM-5 | 3 GRAND BOULEVARD 3 GRAND BOULEVARD 3 ENGLEWOOD 3 WASHINGTON PARK 3 FULLER PARK 3 GRAND BOULEVARD 3 GRAND BOULEVARD 3 DOUGLAS 3 TULLER PARK 3 FULLER PARK | Partially Verified Partially Verified Unverified Unverified Verified Unverified Unverified Unverified Unverified Unverified Unverified Unverified Unverified Unverified Unverified Unverified Unverified Unverified Unverified Unverified Unverified Unverified Unverified Unverified Unverified Unverified Unverified Unverified Unverified Unverified Unverified Unverified Unverified Unverified Unverified Unverified Unverified Unverified Unverified Unverified Unverified Unverified Unverified Unverified Unverified Unverified Unverified Unverified Unverified Unverified Unverified Unverified Unverified Unverified Unverified Unverified Unverified Unverified Unverified Unverified Unverified Unverified Unverified Unverified Unverified Unverified Unverified Unverified Unverified Unverified Unverified Unverified Unverified Unverified Unverified Unverified Unverified Unverified Unverified Unverified Unverified Unverified Unverified Unverified Unverified Unverified Unverified Unverified Unverified Unverified Unverified Unverified Unverified Unverified Unverified Unverified Unverified Unverified Unverified Unverified Unverified Unverified Unverified Unverified Unverified Unverified Unverified Unverified Unverified Unverified Unverified Unverified Unverified Unverified Unverified Unverified Unverified Unverified Unverified Unverified Unverified Unverified Unverified Unverified Unverified Unverified Unverified Unverified Unverified Unverified Unverified Unverified Unverified Unverified Unverified Unverified Unverified Unverified Unverified Unverified Unverified Unverified Unverified Unverified Unverified Unverified Unverified Unverified Unverified Unverified Unverified Unverified Unverified Unverified Unverified Unverified Unverified Unverified Unverified Unverified Unverified Unverified Unverified Unverified Unverified Unverified Unverified Unverified Unverified Unve | |
| 20-03-123-018-0000 20-03-303-019-0000 20-16-200-018-0000 20-16-206-054-0000 20-04-201-017-0000 20-03-104-006-0000 20-03-407-037-0000 17-34-306-032-0000 17-34-306-035-0000 17-34-306-046-0000 17-34-306-039-0000 17-34-309-040-0000 20-04-403-005-00000 20-04-403-008-0000 20-04-403-008-0000 | 4247 S CALUMET AVE 4322 S PRAIRIE AVE 4344 W 56TH PL 5526 S LAFAYETTE AVE 3940 S WELLS ST 307 E PERSHING RD 4436 S VINCENNES AVE 29 E 36TH PL 3666 S WABASH AVE 3660 S WABASH AVE 10 E 37TH ST 3651 S INDIANA AVE 215 W 43RD ST 4319 S WELLS ST 542 E 44TH PL | Owned by City | RM-5 RM-5 RS-3 RS-3 RT-4 B3-3 RM-5 RM-5 RM-5 RM-5 RM-5 RM-5 RM-5 RM-5 | 3 GRAND BOULEVARD 3 GRAND BOULEVARD 3 GRAND BOULEVARD 3 WASHINGTON PARK 3 FULLER PARK 3 GRAND BOULEVARD 3 GRAND BOULEVARD 3 DOUGLAS 3 FULLER PARK 3 FULLER PARK 3 GRAND BOULEVARD | Partially Verified Partially Verified Unverified Partially Verified Partially Verified | |
| 20-03-123-018-0000 20-03-03-019-0000 20-16-200-018-0000 20-16-206-054-0000 20-04-201-017-0000 20-03-104-006-0000 20-03-407-037-0000 17-34-306-032-0000 17-34-306-035-0000 17-34-306-035-0000 17-34-306-046-0000 17-34-306-046-0000 20-04-403-005-0000 20-04-403-005-0000 | 4247 S CALUMET AVE 4322 S PRAIRIE AVE 344 W 56TH PI 5526 S LAFAYETTE AVE 3940 S WELLS ST 307 E PERSHING RD 4436 S VINCENNES AVE 29 E 36TH PL 3656 S WABASH AVE 3660 S WABASH AVE 3660 S WABASH AVE 10 E 37TH ST 3651 S INDIANA AVE 215 W 43RD ST 4319 S WELLS ST | Owned by City | RM-5 RM-5 RS-3 RS-3 RT-4 B3-3 RM-5 RM-5 RM-5 RM-5 RM-5 RM-5 RM-5 B3-1 RS-3 | 3 GRAND BOULEVARD 3 GRAND BOULEVARD 3 ENGLEWOOD 3 WASHINGTON PARK 3 FULLER PARK 3 GRAND BOULEVARD 3 GRAND BOULEVARD 3 DOUGLAS 3 TULLER PARK 3 FULLER PARK | Partially Verified Partially Verified Unverified Unverified Verified Unverified Unverified Unverified Unverified Unverified Unverified Unverified Unverified Unverified Unverified Unverified Unverified Unverified Unverified Unverified Unverified Unverified Unverified Unverified Unverified Unverified Unverified Unverified Unverified Unverified Unverified Unverified Unverified Unverified Unverified Unverified Unverified Unverified Unverified Unverified Unverified Unverified Unverified Unverified Unverified Unverified Unverified Unverified Unverified Unverified Unverified Unverified Unverified Unverified Unverified Unverified Unverified Unverified Unverified Unverified Unverified Unverified Unverified Unverified Unverified Unverified Unverified Unverified Unverified Unverified Unverified Unverified Unverified Unverified Unverified Unverified Unverified Unverified Unverified Unverified Unverified Unverified Unverified Unverified Unverified Unverified Unverified Unverified Unverified Unverified Unverified Unverified Unverified Unverified Unverified Unverified Unverified Unverified Unverified Unverified Unverified Unverified Unverified Unverified Unverified Unverified Unverified Unverified Unverified Unverified Unverified Unverified Unverified Unverified Unverified Unverified Unverified Unverified Unverified Unverified Unverified Unverified Unverified Unverified Unverified Unverified Unverified Unverified Unverified Unverified Unverified Unverified Unverified Unverified Unverified Unverified Unverified Unverified Unverified Unverified Unverified Unverified Unverified Unverified Unverified Unverified Unverified Unverified Unverified Unverified Unverified Unverified Unverified Unverified Unverified Unverified Unverified Unverified Unverified Unverified Unverified Unverified Unverified Unverified Unverified Unverified Unverified Unverified Unverified Unve | |
| 20-03-123-018-0000 20-03-303-019-0000 20-16-200-018-0000 20-16-206-054-0000 20-04-201-017-0000 20-03-407-037-0000 17-34-306-022-0000 17-34-306-035-0000 17-34-306-035-0000 17-34-306-039-0000 17-34-306-04000 17-34-306-04000 20-04-403-005-0000 20-04-403-005-0000 20-04-403-005-0000 20-03-408-027-0000 20-03-408-027-0000 | 4247 S CALUMET AVE 4322 S PRAIRIE AVE 4344 W 56TH PL 5526 S LAFAYETTE AVE 3940 S WELLS ST 307 E PERSHING RD 4436 S VINCENNES AVE 29 E 36TH PL 3656 S WABASH AVE 3666 S WABASH AVE 3666 S WABASH AVE 10 E 37TH ST 3651 S INDIANA AVE 215 W 43RD ST 4319 S WELLS ST 542 E 44TH PL 4734 S PRINCETON AVE | Owned by City | RM-5 RM-5 RS-3 RS-3 RT-4 B3-3 RM-5 RM-5 RM-5 RM-5 C2-3 RM-5 C2-3 RM-5 B3-1 RS-3 | 3 GRAND BOULEVARD 3 GRAND BOULEVARD 3 ENGLEWOOD 3 WASHINGTON PARK 3 FULLER PARK 3 GRAND BOULEVARD 3 GRAND BOULEVARD 3 DOUGLAS 3 FULLER PARK 3 FULLER PARK 3 GRAND BOULEVARD 3 FULLER PARK | Partially Verified Partially Verified Unverified | |
| 20-03-123-018-0000 20-03-03-019-0000 20-16-206-054-0000 20-16-206-054-0000 20-04-201-017-0000 20-03-104-006-0000 20-03-407-037-0000 17-34-306-032-0000 17-34-306-033-0000 17-34-306-039-0000 17-34-306-039-0000 17-34-306-039-0000 17-34-309-0000 20-04-403-005-0000 20-04-403-005-0000 20-04-403-005-0000 20-01-121-018-0000 20-10-121-018-0000 20-10-121-018-0000 20-10-121-018-0000 | 4247 S CALUMET AVE 4322 S PRAIRIE AVE 344 W 56TH PL 5526 S LAFAYETTE AVE 3940 S WELLS ST 307 E PERSHING RD 4436 S VINCENNES AVE 29 E 36TH PL 3656 S WABASH AVE 3660 S WABASH AVE 3660 S WABASH AVE 10 E 37TH ST 3651 S INDIANA AVE 215 W 43RD ST 4319 S WELLS ST 542 E 44TH PL 4734 S PRINCETON AVE 209 E 50TH ST 5037 S INDIANA AVE 5131 S CALUMET AVE | Owned by City | RM-5 RM-5 RS-3 RS-3 RT-4 B3-3 RM-5 RM-5 RM-5 RM-5 C2-3 RM-5 C2-3 RM-5 B3-1 RS-3 RT-4 RS-3 RM-5 | 3 GRAND BOULEVARD 3 GRAND BOULEVARD 3 ENGLEWOOD 3 WASHINGTON PARK 3 FULLER PARK 3 GRAND BOULEVARD 3 GRAND BOULEVARD 3 DOUGLAS 3 FULLER PARK 3 FULLER PARK 3 GRAND BOULEVARD 3 FULLER PARK 3 GRAND BOULEVARD 3 WASHINGTON PARK | Partially Verified Partially Verified Unverified Unverified Unverified Unverified Unverified Unverified Unverified Unverified Unverified Unverified Unverified Unverified Unverified Unverified Unverified Unverified Unverified Unverified Unverified Unverified Unverified Unverified Unverified Unverified Unverified Unverified Unverified Unverified Unverified Unverified Unverified Unverified Unverified Unverified Unverified Unverified Unverified Unverified Unverified Unverified Unverified Unverified Unverified Unverified Unverified Unverified Unverified Unverified Unverified Unverified Unverified Unverified Unverified Unverified Unverified Unverified Unverified Unverified Unverified Unverified Unverified Unverified Unverified Unverified Unverified Unverified Unverified Unverified Unverified Unverified Unverified Unverified Unverified Unverified Unverified Unverified Unverified Unverified Unverified Unverified Unverified Unverified Unverified Unverified Unverified Unverified Unverified Unverified Unverified Unverified Unverified Unverified Unverified Unverified Unverified Unverified Unverified Unverified Unverified Unverified Unverified Unverified Unverified Unverified Unverified Unverified Unverified Unverified Unverified Unverified Unverified Unverified Unverified Unverified Unverified Unverified Unverified Unverified Unverified Unverified Unverified Unverified Unverified Unverified Unverified Unverified Unverified Unverified Unverified Unverified Unverified Unverified Unverified Unverified Unverified Unverified Unverified Unverified Unverified Unverified Unverified Unverified Unverified Unverified Unverified Unverified Unverified Unverified Unverified Unverified Unverified Unverified Unverified Unverified Unverified Unverified Unverified Unverified Unverified Unverified Unverified Unverified Unverified Unverified Unverified Unverified Unverified Un | |
| 20-03-123-018-0000 20-03-03-019-0000 20-16-200-018-0000 20-16-206-054-0000 20-04-201-017-0000 20-03-104-00-60000 20-03-407-037-0000 17-34-306-032-0000 17-34-306-033-0000 17-34-306-035-0000 17-34-306-046-0000 17-34-306-046-0000 17-34-306-046-0000 20-04-403-005-0000 20-04-403-005-0000 20-04-403-005-0000 20-01-121-018-0000 20-10-121-018-0000 20-10-121-018-0000 20-10-306-007-0000 20-10-306-007-0000 20-10-306-007-0000 | 4247 S CALUMET AVE 4322 S PRAIRIE AVE 344 W 56TH PI 5526 S LAFAYETTE AVE 3940 S WELLS ST 307 E PERSHING RD 4436 S VINCENNES AVE 29 E 36TH PL 3666 S WABASH AVE 3660 S WABASH AVE 10 E 37TH ST 3651 S INDIANA AVE 215 W 43RD ST 4319 S WELLS ST 542 E 44TH PL 4734 S PRINCETON AVE 209 E 50TH ST 5037 S INDIANA AVE 5131 S CALUMET AVE 5213 S CALUMET AVE | Owned by City | RM-5 RM-5 RS-3 RS-3 RT-4 B3-3 RM-5 RM-5 RM-5 RM-5 RM-5 RM-5 RM-5 B3-1 RS-3 RT-4 RS-3 RT-4 RS-3 RM-5 B3-3 RM-5 B3-3 RM-5 | 3 GRAND BOULEVARD 3 GRAND BOULEVARD 3 ENGLEWOOD 3 WASHINGTON PARK 3 FULLER PARK 3 GRAND BOULEVARD 3 GRAND BOULEVARD 3 DOUGLAS 3 FULLER PARK 3 FULLER PARK 3 GRAND BOULEVARD 3 WASHINGTON PARK | Partially Verified Partially Verified Unverified | |
| 20-03-123-018-0000 20-03-303-019-0000 20-16-200-018-0000 20-16-206-054-0000 20-04-201-017-0000 20-03-104-006-0000 20-03-407-037-0000 17-34-306-032-0000 17-34-306-035-0000 17-34-306-035-0000 17-34-306-035-0000 17-34-306-035-0000 20-04-403-005-0000 20-04-403-005-0000 20-04-403-005-0000 20-03-408-027-0000 20-10-121-018-0000 20-10-121-018-0000 20-10-306-007-0000 20-10-306-007-0000 20-10-306-007-00000 20-10-307-0013-00000 | 4247 S CALUMET AVE 4322 S PRAIRIE AVE 4322 S PRAIRIE AVE 3344 W 56TH PL 5526 S LAFAYETTE AVE 3940 S WELLS ST 307 E PERSHING RD 4436 S VINCENNES AVE 29 E 36TH PL 3666 S WABASH AVE 3666 S WABASH AVE 3666 S WABASH AVE 10 E 37TH ST 3651 S INDIANA AVE 215 W 43RD ST 4319 S WELLS ST 542 E 44TH PL 4734 S PRINCETON AVE 209 E 30TH ST 5037 S INDIANA AVE 5131 S CALUMET AVE 5213 S CALUMET AVE 5213 S CALUMET AVE 5213 S CALUMET AVE | Owned by City | RM-5 RM-5 RS-3 RS-3 RT-4 B3-3 RM-5 RM-5 RM-5 RM-5 RM-5 RM-5 RM-5 B3-1 RS-3 RT-4 RS-3 RT-4 RS-3 RM-5 B3-1 RS-3 RM-5 | 3 GRAND BOULEVARD 3 GRAND BOULEVARD 3 GRAND BOULEVARD 3 WASHINGTON PARK 3 FULLER PARK 3 GRAND BOULEVARD 3 GRAND BOULEVARD 3 DOUGLAS 3 FULLER PARK 3 GRAND BOULEVARD 3 WASHINGTON PARK 3 WASHINGTON PARK | Partially Verified Partially Verified Unverified | |
| 20-03-123-018-0000 20-03-03-019-0000 20-16-206-054-0000 20-16-206-054-0000 20-04-201-017-0000 20-03-104-006-0000 20-03-407-037-0000 17-34-306-032-0000 17-34-306-033-0000 17-34-306-033-0000 17-34-306-039-0000 17-34-309-0000 17-34-309-0000 17-34-309-0000 17-34-309-0000 20-04-403-005-0000 20-04-403-005-0000 20-03-408-027-00000 20-10-121-005-0000 20-10-121-005-0000 20-10-306-027-0000 20-10-306-027-0000 20-10-306-027-0000 20-10-307-013-0000 20-10-307-013-0000 | 4247 S CALUMET AVE 4322 S PRAIRIE AVE 344 W 56TH PL 526 S LAFAYETTE AVE 3940 S WELLS ST 307 E PERSHING RD 4436 S VINCENNES AVE 29 E 36TH PL 3656 S WABASH AVE 3666 S WABASH AVE 3666 S WABASH AVE 10 E 37TH ST 3651 S INDIANA AVE 215 W 43RD ST 4319 S WELLS ST 542 E 44TH PL 4734 S PRINCETON AVE 209 E 30TH ST 5037 S INDIANA AVE 5131 S CALUMET AVE 5213 S CALUMET AVE 5213 S CALUMET AVE 5245 S STATE ST 4711 S CALUMET AVE | Owned by City | RM-5 RM-5 RS-3 RS-3 RT-4 B3-3 RM-5 RM-5 RM-5 C2-3 RM-5 RM-5 RM-5 B3-1 RS-3 RT-4 RS-3 RM-5 B3-3 RM-5 B3-3 RM-5 B3-3 | 3 GRAND BOULEVARD 3 GRAND BOULEVARD 3 ENGLEWOOD 3 WASHINGTON PARK 3 FULLER PARK 3 GRAND BOULEVARD 3 GRAND BOULEVARD 3 DOUGLAS 3 GRAND BOULEVARD 3 GRAND BOULEVARD 3 GRAND BOULEVARD 3 WASHINGTON PARK | Partially Verified Partially Verified Unverified | |
| 20-03-123-018-0000 20-03-03-019-0000 20-16-206-054-0000 20-16-206-054-0000 20-04-201-017-0000 20-03-104-006-0000 20-03-407-037-0000 17-34-306-032-0000 17-34-306-033-0000 17-34-306-035-0000 17-34-306-046-0000 17-34-306-046-0000 17-34-306-046-0000 17-34-306-046-0000 17-34-306-046-0000 17-34-306-046-0000 17-34-306-046-0000 17-34-306-046-0000 17-34-306-046-0000 17-34-309-04000 17-34-309-04000 17-34-309-04000 17-34-309-04000 17-34-309-04000 17-34-309-04000 17-34-309-04000 17-34-309-04000 17-34-309-04000 17-34-309-04000 17-34-309-04000 17-34-309-04000 17-34-309-04000 17-34-309-04000 17-34-309-04000 17-34-309-04000 17-34-309-04000 17-34-309-04000 17-34-309-04000 17-34-309-04000 17-34-309-04000 17-34-309-04000 17-34-309-04000 17-34-309-04000 17-34-309-04000 17-34-309-04000 17-34-309-04000 17-34-309-04000 17-34-309-04000 17-34-309-04000 17-34-309-04000 17-34-309-04000 17-34-309-04000 17-34-309-04000 17-34-309-04000 17-34-309-04000 17-34-309-04000 17-34-309-04000 17-34-309-04000 17-34-309-04000 17-34-309-04000 17-34-309-04000 17-34-309-04000 17-34-309-04000 17-34-309-04000 17-34-309-04000 17-34-309-04000 17-34-309-04000 17-34-309-04000 17-34-309-04000 17-34-309-04000 17-34-309-04000 17-34-309-04000 17-34-309-04000 17-34-309-04000 17-34-309-04000 17-34-309-04000 17-34-309-04000 17-34-309-04000 17-34-309-04000 17-34-309-04000 17-34-309-04000 17-34-309-04000 17-34-309-04000 17-34-309-04000 17-34-309-04000 17-34-309-04000 17-34-309-04000 17-34-309-04000 17-34-309-04000 17-34-309-04000 17-34-309-04000 17-34-309-04000 17-34-309-04000 17-34-309-04000 17-34-309-04000 17-34-309-04000 17-34-309-04000 17-34-309-04000 17-34-309-04000 17-34-309-04000 17-34-309-04000 17-34-309-04000 17-34-309-04000 17-34-309-04000 17-34-309-04000 17-34-309-040000 17-34-309-040000 17-34-309-04000000000000000000000000000000 | 4247 S CALUMET AVE 4322 S PRAIRIE AVE 344 W 56TH PL 5526 S LAFAYETTE AVE 3940 S WELLS ST 307 E PERSHING RD 4436 S VINCENNES AVE 29 E 36TH PL 3665 S WABASH AVE 3660 S WABASH AVE 3666 S WABASH AVE 10 E 37TH ST 3651 S INDIANA AVE 215 W 43RD ST 4319 S WELLS ST 542 E 44TH PL 47734 S PRINCETON AVE 209 E 50TH ST 5037 S INDIANA AVE 5131 S CALUMET AVE 5345 S STATE ST 4711 S CALUMET AVE 5345 S STATE ST | Owned by City | RM-5 RM-5 RS-3 RS-3 RT-4 B3-3 RM-5 RM-5 RM-5 RM-5 RM-5 B3-1 RS-3 RT-4 RS-3 RT-4 RS-3 RM-5 B3-3 RM-5 B3-3 RM-5 B3-3 RM-5 | 3 GRAND BOULEVARD 3 GRAND BOULEVARD 3 ENGLEWOOD 3 WASHINGTON PARK 3 FULLER PARK 3 GRAND BOULEVARD 3 GRAND BOULEVARD 3 DOUGLAS 3 FULLER PARK 3 FULLER PARK 3 GRAND BOULEVARD 3 GRAND BOULEVARD 3 GRAND BOULEVARD 3 WASHINGTON PARK 3 WASHINGTON PARK 3 WASHINGTON PARK 3 GRAND BOULEVARD 3 GRAND BOULEVARD 3 GRAND BOULEVARD 3 WASHINGTON PARK 3 WASHINGTON PARK 3 WASHINGTON PARK 3 GRAND BOULEVARD 3 GRAND BOULEVARD 3 GRAND BOULEVARD | Partially Verified Partially Verified Unverified | |
| 20-03-123-018-0000 20-03-303-019-0000 20-16-200-018-0000 20-16-206-054-0000 20-04-201-017-0000 20-03-104-006-0000 20-03-407-037-0000 17-34-306-032-0000 17-34-306-032-0000 17-34-306-035-0000 17-34-306-035-0000 17-34-306-035-0000 17-34-306-035-0000 20-04-403-005-0000 20-04-403-005-0000 20-04-403-005-0000 20-10-101-005-0000 20-10-101-05-0000 20-10-101-05-0000 20-10-101-0000 20-10-101-00000 20-10-105-002-0000 20-10-105-002-0000 20-10-105-002-0000 20-10-306-002-0000 20-10-306-002-0000 20-10-105-002-0000 20-10-306-002-0000 20-10-309-055-00000 20-10-309-055-10-0000 20-10-309-055-10-0000 20-10-309-055-10-0000 | 4247 S CALUMET AVE 4322 S PRAIRIE AVE 4322 S PRAIRIE AVE 3344 W 56TH PL 5526 S LAFAYETTE AVE 3940 S WELLS ST 307 E PERSHING RD 4436 S VINCENNES AVE 29 E 36TH PL 3666 S WABASH AVE 3666 S WABASH AVE 3666 S WABASH AVE 10 E 37TH ST 3651 S INDIANA AVE 215 W 43RD ST 4319 S WELLS ST 542 E 44TH PL 4734 S PRINCETON AVE 209 E 30TH ST 5037 S INDIANA AVE 5131 S CALUMET AVE 5213 S CALUMET AVE 5345 S STATE ST 4711 S CALUMET AVE 530 W GARFIELD BLVD 5422 S MICHIGAN AVE | Owned by City | RM-5 RM-5 RS-3 RS-3 RT-4 B3-3 RM-5 RM-5 RM-5 RM-5 RM-5 RM-5 RM-5 B3-1 RS-3 RM-4 RS-3 RM-5 B3-3 RM-5 B3-3 RM-5 B3-3 RM-5 B3-3 RM-5 | 3 GRAND BOULEVARD 3 GRAND BOULEVARD 3 ENGLEWOOD 3 WASHINGTON PARK 3 FULLER PARK 3 GRAND BOULEVARD 3 GRAND BOULEVARD 3 DOUGLAS 3 GRAND BOULEVARD 3 GRAND BOULEVARD 3 GRAND BOULEVARD 3 WASHINGTON PARK | Partially Verified Partially Verified Unverified | |
| 20-03-123-018-0000 20-03-03-019-0000 20-16-206-054-0000 20-16-206-054-0000 20-04-201-017-0000 20-03-104-006-0000 20-03-407-037-0000 17-34-306-032-0000 17-34-306-033-0000 17-34-306-033-0000 17-34-306-033-0000 17-34-309-0000 17-34-309-0000 20-04-03-005-0000 20-04-03-005-0000 20-04-03-005-0000 20-01-01-01-01-0000 20-10-121-01-0000 20-10-1306-022-0000 20-10-307-013-0000 20-10-105-002-0000 20-10-105-002-0000 20-10-105-002-0000 20-10-105-002-0000 20-10-105-002-0000 20-10-105-002-0000 20-10-105-002-0000 20-10-105-002-0000 20-10-105-002-0000 20-10-109-002-0000 20-10-109-002-0000 20-10-109-002-0000 20-10-109-002-0000 20-10-109-002-0000 20-10-109-002-0000 20-10-109-002-0000 20-10-109-002-0000 20-10-109-002-0000 | 4247 S CALUMET AVE 4322 S PRAIRIE AVE 344 W 56TH PL 5526 S LAFAYETTE AVE 3940 S WELLS ST 307 E PERSHING RD 4436 S VINCENNES AVE 29 E 36TH PL 3656 S WABASH AVE 3666 S WABASH AVE 3666 S WABASH AVE 10 E 37TH ST 3651 S INDIANA AVE 215 W 43RD ST 4319 S WELLS ST 542 E 44TH PL 4734 S PRINCETON AVE 209 E 50TH ST 5037 S INDIANA AVE 5131 S CALUMET AVE 5213 S CALUMET AVE 5213 S CALUMET AVE 5213 S CALUMET AVE 5242 S MICHIGAN AVE 350 W GARFIELD BLVD 5422 S MICHIGAN AVE 315 W 44RH PL | Owned by City | RM-5 RM-5 RS-3 RS-3 RT-4 B3-3 RM-5 RM-5 RM-5 RM-5 C2-3 RM-5 B3-1 RS-3 RT-4 RS-3 RM-5 B3-3 RM-5 B3-3 RM-5 RM-5 | 3 GRAND BOULEVARD 3 GRAND BOULEVARD 3 ENGLEWOOD 3 WASHINGTON PARK 3 FULLER PARK 3 GRAND BOULEVARD 3 GRAND BOULEVARD 3 DOUGLAS 3 FULLER PARK 3 GRAND BOULEVARD 3 GRAND BOULEVARD 3 WASHINGTON PARK 3 WASHINGTON PARK 3 WASHINGTON PARK 3 WASHINGTON PARK 3 GRAND BOULEVARD 3 FULLER PARK 3 WASHINGTON PARK 3 FULLER PARK 3 WASHINGTON PARK 3 WASHINGTON PARK 3 WASHINGTON PARK | Partially Verified Partially Verified Unverified | |
| 20-03-123-018-0000 20-03-03-019-0000 20-16-206-054-0000 20-16-206-054-0000 20-04-201-017-0000 20-03-104-006-0000 20-03-407-037-0000 17-34-306-032-0000 17-34-306-033-0000 17-34-306-035-0000 17-34-306-046-0000 17-34-306-046-0000 17-34-309-04000 20-04-03-005-0000 20-04-03-005-0000 20-03-408-027-0000 20-10-121-018-0000 20-10-121-018-0000 20-10-307-013-0000 20-10-307-013-0000 20-10-307-013-0000 20-10-309-015-01000 20-10-309-015-010000 20-10-309-015-010000 20-09-211-005-0000 20-09-211-005-0000 20-09-211-005-0000 | 4247 S CALUMET AVE 4322 S PRAIRIE AVE 4322 S PRAIRIE AVE 3344 W 56TH PL 5526 S LAFAYETTE AVE 3940 S WELLS ST 307 E PERSHING RD 4436 S VINCENNES AVE 29 E 36TH PL 3666 S WABASH AVE 3666 S WABASH AVE 3666 S WABASH AVE 10 E 37TH ST 3651 S INDIANA AVE 215 W 43RD ST 4319 S WELLS ST 542 E 44TH PL 4734 S PRINCETON AVE 209 E 30TH ST 5037 S INDIANA AVE 5131 S CALUMET AVE 5213 S CALUMET AVE 5345 S STATE ST 4711 S CALUMET AVE 530 W GARFIELD BLVD 5422 S MICHIGAN AVE | Owned by City | RM-5 RM-5 RS-3 RS-3 RT-4 B3-3 RM-5 RM-5 RM-5 RM-5 RM-5 RM-5 RM-5 B3-1 RS-3 RM-4 RS-3 RM-5 B3-3 RM-5 B3-3 RM-5 B3-3 RM-5 B3-3 RM-5 | 3 GRAND BOULEVARD 3 GRAND BOULEVARD 3 GRAND BOULEVARD 3 ENGLEWOOD 3 WASHINGTON PARK 3 FULLER PARK 3 GRAND BOULEVARD 3 DOUGLAS 3 FULLER PARK 3 GRAND BOULEVARD 3 WASHINGTON PARK 3 WASHINGTON PARK 3 WASHINGTON PARK 3 WASHINGTON PARK 3 GRAND BOULEVARD 3 FULLER PARK 3 GRAND BOULEVARD 3 FULLER PARK 3 WASHINGTON PARK 3 GRAND BOULEVARD 3 FULLER PARK 3 WASHINGTON PARK 3 GRAND BOULEVARD 3 FULLER PARK 3 FULLER PARK 3 FULLER PARK | Partially Verified Partially Verified Unverified Unveri | |
| 20-03-123-018-0000 20-03-03-019-0000 20-16-206-054-0000 20-16-206-054-0000 20-04-201-017-0000 20-03-104-006-0000 20-03-407-037-0000 17-34-306-032-0000 17-34-306-033-0000 17-34-306-033-0000 17-34-306-033-0000 17-34-309-0000 17-34-309-0000 20-04-03-005-0000 20-04-03-005-0000 20-04-03-005-0000 20-01-01-01-01-0000 20-10-121-01-0000 20-10-1306-022-0000 20-10-307-013-0000 20-10-105-002-0000 20-10-105-002-0000 20-10-105-002-0000 20-10-105-002-0000 20-10-105-002-0000 20-10-105-002-0000 20-10-105-002-0000 20-10-105-002-0000 20-10-105-002-0000 20-10-109-002-0000 20-10-109-002-0000 20-10-109-002-0000 20-10-109-002-0000 20-10-109-002-0000 20-10-109-002-0000 20-10-109-002-0000 20-10-109-002-0000 20-10-109-002-0000 | 4247 S CALUMET AVE 4322 S PRAIRIE AVE 4344 W 56TH PL 5526 S LAFAYETTE AVE 3940 S WELLS ST 307 E PERSHING RD 4436 S VINCENNES AVE 29 E 36TH PL 3666 S WABASH AVE 3666 S WABASH AVE 3666 S WABASH AVE 10 E 37TH ST 3651 S INDIANA AVE 215 W 43RD ST 4319 S WELLS ST 542 E 44TH PL 4734 S PRINCETON AVE 209 E 50TH ST 5037 S INDIANA AVE 5131 S CALUMET AVE 5345 S STATE ST 4711 S CALUMET AVE 5345 S STATE ST 4711 S CALUMET AVE 530 W GARRIELD BLVD 5422 S MICHIGAN AVE 315 W 48TH PL | Owned by City | RM-5 RM-5 RS-3 RS-3 RT-4 B3-3 RM-5 RM-5 RM-5 RM-5 RM-5 RM-5 B3-1 RS-3 RT-4 RS-3 RM-5 B3-3 RM-5 B3-3 RM-5 B3-3 RM-5 RM-5 RM-5 RM-5 RM-5 RM-5 RM-5 RM-5 | 3 GRAND BOULEVARD 3 GRAND BOULEVARD 3 ENGLEWOOD 3 WASHINGTON PARK 3 FULLER PARK 3 GRAND BOULEVARD 3 GRAND BOULEVARD 3 DOUGLAS 3 FULLER PARK 3 GRAND BOULEVARD 3 GRAND BOULEVARD 3 WASHINGTON PARK 3 WASHINGTON PARK 3 WASHINGTON PARK 3 WASHINGTON PARK 3 GRAND BOULEVARD 3 FULLER PARK 3 WASHINGTON PARK 3 FULLER PARK 3 WASHINGTON PARK 3 WASHINGTON PARK 3 WASHINGTON PARK | Partially Verified Partially Verified Unverified | |
| 20-03-123-018-0000 20-03-303-019-0000 20-16-200-018-0000 20-16-206-054-0000 20-04-201-017-0000 20-03-104-006-0000 20-03-407-037-0000 17-34-306-032-0000 17-34-306-035-0000 17-34-306-035-0000 17-34-306-035-0000 17-34-306-035-0000 17-34-306-035-0000 20-03-408-035-0000 20-04-403-005-0000 20-04-403-005-0000 20-03-408-027-0000 20-10-101-005-0000 20-10-101-05-0000 20-10-101-05-0000 20-10-105-0000 20-10-105-0000 20-10-105-0000 20-10-105-0000 20-10-105-0000 20-10-309-051-0000 20-10-309-051-0000 20-10-309-051-0000 20-10-309-051-0000 20-09-211-005-0000 20-09-211-005-0000 20-09-211-005-0000 20-09-211-005-0000 20-09-211-005-0000 20-09-211-005-0000 | 4247 S CALUMET AVE 4322 S PRAIRIE AVE 4322 S PRAIRIE AVE 3344 W 56TH PL 5526 S LAFAYETTE AVE 3940 S WELLS ST 397 E PERSHING RD 4436 S VINCENNES AVE 29 E 36TH PL 3666 S WABASH AVE 3666 S WABASH AVE 3666 S WABASH AVE 16 E 37TH ST 3651 S INDIANA AVE 215 W 43RD ST 4319 S WELLS ST 542 E 44TH PL 4734 S PRINCETON AVE 209 E 30TH ST 5037 S INDIANA AVE 5131 S CALUMET AVE 5213 S CALUMET AVE 5345 S STATE ST 4711 S CALUMET AVE 530 W GARFIELD BLVD 5422 S MICHIGAN AVE 315 W 48TH PL 5111 S CHILUMET AVE 315 W 48TH PL 5011 S SHIELDS AVE 4810 S WABASH AVE | Owned by City | RM-5 RM-5 RS-3 RS-3 RS-3 RT-4 B3-3 RM-5 RM-5 RM-5 RM-5 RM-5 RM-5 B3-1 RS-3 RT-4 RS-3 RM-5 B3-3 RM-5 B3-3 RM-5 RM-5 RM-5 RM-5 RM-5 RM-5 RM-7 RS-3 RM-7 RS-3 RM-7 RM-7 RM-7 RM-7 RM-7 RM-7 RM-7 RM-7 | 3 GRAND BOULEVARD 3 GRAND BOULEVARD 3 GRAND BOULEVARD 3 WASHINGTON PARK 3 FULLER PARK 3 GRAND BOULEVARD 3 GRAND BOULEVARD 3 DOUGLAS 3 WOLLER PARK 3 FULLER PARK 3 GRAND BOULEVARD 3 GRAND BOULEVARD 3 WASHINGTON PARK 3 WASHINGTON PARK 3 WASHINGTON PARK 3 GRAND BOULEVARD 3 FULLER PARK 3 WASHINGTON PARK 3 FULLER PARK 3 GRAND BOULEVARD | Partially Verified Partially Verified Unverified | |
| 20-03-123-018-0000 20-03-303-019-0000 20-16-200-018-0000 20-16-206-054-0000 20-04-201-017-0000 20-03-104-006-0000 20-03-407-037-0000 17-34-306-032-0000 17-34-306-032-0000 17-34-306-035-0000 17-34-306-035-0000 17-34-306-035-0000 17-34-306-035-0000 20-03-408-035-0000 20-04-403-005-0000 20-04-403-005-0000 20-03-408-027-0000 20-03-408-027-0000 20-10-10-10-05-0000 20-10-306-007-0000 20-10-307-013-0000 20-10-307-013-0000 20-10-309-015-010-0000 20-10-309-015-0000 20-10-309-015-0000 20-10-10-05-00000 20-10-10-05-00000 20-10-10-05-00000 20-10-10-05-00000 20-10-10-05-00000 20-10-10-05-00000 20-10-10-10-05-00000 20-10-10-10-05-00000 20-10-10-10-05-00000 20-10-10-10-05-00000 20-10-10-10-05-00000 20-10-10-10-05-00000 20-10-10-10-05-00000 20-10-10-10-05-00000 20-10-10-10-05-00000 20-10-10-10-05-00000 20-10-10-10-05-00000 20-10-10-10-05-00000 20-10-10-10-05-00000 | 4247 S CALUMET AVE 4322 S PRAIRIE AVE 344 W 56TH PL 526 S LAFAYETTE AVE 3940 S WELLS ST 307 E PERSHING RD 4436 S VINCENNES AVE 29 E 36TH PL 3656 S WABASH AVE 3660 S WABASH AVE 3660 S WABASH AVE 10 E 37TH ST 3651 S INDIANA AVE 215 W 43RD ST 4319 S WELLS ST 542 E 44TH PL 4734 S PRINCETON AVE 209 E 30TH ST 5037 S INDIANA AVE 5131 S CALUMET AVE 5131 S CALUMET AVE 5213 S CALUMET AVE 5213 S CALUMET AVE 5360 S WABASH AVE 315 W 48TH PL 5011 S SHIELDS AVE 411 S CALUMET AVE 513 S TO SHIELD BLVD 5422 S MICHIGAN AVE 315 W 48TH PL 5011 S SHIELDS AVE 4181 S SHABASH AVE 318 E 49TH ST 5213 S WABASH AVE 5138 S WABASH AVE | Owned by City | RM-5 RM-5 RS-3 RS-3 RS-3 RM-5 RM-5 RM-5 RM-5 RM-5 RM-5 RM-5 B3-1 RS-3 RM-5 B3-1 RS-3 RM-5 B3-1 RS-3 RM-5 RM-5 RM-5 RM-5 RM-5 RM-5 RM-7 RM-7 RM-7 RM-7 RM-7 RM-7 RM-7 RM-7 | 3 GRAND BOULEVARD 3 GRAND BOULEVARD 3 GRAND BOULEVARD 3 WASHINGTON PARK 3 FULLER PARK 3 GRAND BOULEVARD 3 GRAND BOULEVARD 3 DOUGLAS 3 WOLLER PARK 3 FULLER PARK 3 GRAND BOULEVARD 3 GRAND BOULEVARD 3 WASHINGTON PARK 3 WASHINGTON PARK 3 WASHINGTON PARK 3 FULLER PARK 3 GRAND BOULEVARD 3 WASHINGTON PARK | Partially Verified Partially Verified Unverified | |
| 20-03-123-018-0000 20-03-03-019-0000 20-16-206-054-0000 20-16-206-054-0000 20-03-104-006-0000 20-03-104-006-0000 20-03-407-037-0000 17-34-306-032-0000 17-34-306-033-0000 17-34-306-033-0000 17-34-306-035-0000 17-34-306-039-0000 17-34-306-039-0000 17-34-306-039-0000 17-34-309-044-0000 20-04-403-005-0000 20-04-403-005-0000 20-03-048-007-0000 20-10-121-018-0000 20-10-121-018-0000 20-10-307-013-0000 20-10-307-013-0000 20-10-307-013-0000 20-10-309-021-0000 20-10-309-021-0000 20-10-309-021-0000 20-10-10-0000 20-10-10-0000 20-10-10-0000 20-10-10-0000 20-10-10-0000 20-10-10-0000 20-10-10-0000 20-10-10-0000 20-10-10-0000 20-10-10-0000 20-10-10-0000 20-10-10-0000 20-10-10-0000 20-10-10-0000 20-10-10-00000 20-10-10-0000 20-10-10-00000 20-10-10-00000 20-10-10-00000 20-10-301-024-0000 20-10-301-024-0000 20-10-301-031-048-0000 20-10-301-031-048-0000 | 4247 S CALUMET AVE 4322 S PRAIRIE AVE 344 W 56TH PL 5526 S LAFAYETTE AVE 3940 S WELLS ST 307 E PERSHING RD 4436 S VINCENNES AVE 29 E 36TH PL 3665 S WABASH AVE 3666 S WABASH AVE 3666 S WABASH AVE 10 E 37TH ST 3651 S INDIANA AVE 215 W 43RD ST 4319 S WELLS ST 542 E 44TH PL 47734 S PRINCETON AVE 209 E 50TH ST 5037 S INDIANA AVE 5131 S CALUMET AVE 5345 S STATE ST 4711 S CALUMET AVE 5345 S TATE ST 4711 S CALUMET AVE 350 W GARFIELD BLVD 5422 S MICHIGAN AVE 315 W 48TH PL 5011 S SHIELDS AVE 4810 S WABASH AVE | Owned by City | RM-5 RM-5 RS-3 RS-3 RT-4 B3-3 RM-5 RM-5 RM-5 RM-5 RM-5 RM-5 B3-1 RS-3 RT-4 RS-3 RM-5 B3-3 RM-5 B3-3 RM-5 RM-5 RM-5 RM-5 RM-5 RS-3 RT-4 RS-3 RM-5 RM-5 RM-5 RM-5 RM-5 RM-5 RM-5 RM-5 | 3 GRAND BOULEVARD 3 GRAND BOULEVARD 3 ENGLEWOOD 3 WASHINGTON PARK 3 FULLER PARK 3 GRAND BOULEVARD 3 GRAND BOULEVARD 3 DOUGLAS 3 FULLER PARK 3 GRAND BOULEVARD 3 GRAND BOULEVARD 3 GRAND BOULEVARD 3 WASHINGTON PARK 3 WASHINGTON PARK 3 WASHINGTON PARK 3 WASHINGTON PARK 3 GRAND BOULEVARD 3 FULLER PARK 3 FULLER PARK 3 FULLER PARK 3 FULLER PARK 3 GRAND BOULEVARD 3 WASHINGTON PARK 3 WASHINGTON PARK 3 WASHINGTON PARK | Partially Verified Partially Verified Unverified | |
| 20-03-123-018-0000 20-03-03-019-0000 20-16-206-054-0000 20-16-206-054-0000 20-04-201-017-0000 20-03-104-006-0000 20-03-407-037-0000 17-34-306-032-0000 17-34-306-033-0000 17-34-306-033-0000 17-34-306-035-0000 17-34-306-046-0000 20-04-03-005-0000 20-04-03-005-0000 20-03-408-027-0000 20-03-408-027-0000 20-10-121-018-0000 20-10-121-018-0000 20-10-307-018-0000 20-10-307-018-0000 20-10-309-018-0000 20-10-309-018-0000 20-09-211-005-0000 20-09-211-005-0000 20-09-211-005-0000 20-09-211-005-0000 20-10-106-0021-0000 20-10-106-0021-0000 20-10-106-0021-0000 20-10-106-0021-0000 20-10-106-0010-0000 20-10-106-0010-0000 20-10-106-0010-0000 20-10-106-0010-0000 20-10-106-0010-0000 20-10-106-0010-0000 20-10-106-0010-0000 20-10-106-0010-0000 20-10-106-0010-0000 20-10-106-0010-0000 20-10-106-0010-0000 20-10-301-048-0000 20-10-318-002-0000 20-09-318-002-0000 20-09-318-002-0000 | 4247 S CALUMET AVE 4322 S PRAIRIE AVE 4324 W 56TH PL 5526 S LAFAYETTE AVE 3940 S WELLS ST 307 E PERSHING RD 4436 S VINCENNES AVE 29 E 36TH PL 3666 S WABASH AVE 3660 S WABASH AVE 3666 S WABASH AVE 10 E 37TH ST 3651 S INDIANA AVE 215 W 43RD ST 4319 S WELLS ST 542 E 44TH PL 4734 S PRINCETON AVE 209 E 50TH ST 5037 S INDIANA AVE 5131 S CALUMET AVE 5345 S STATE ST 4711 S CALUMET AVE 5345 S STATE ST 5471 S WABASH AVE 518 S MICHIGAN AVE 518 S MICHIGAN AVE 518 S MICHIGAN AVE 518 S MICHIGAN AVE 519 E GARFIELD BLVD 5351 S UNION AVE | Owned by City | RM-5 RM-5 RS-3 RS-3 RT-4 B3-3 RM-5 RM-5 RM-5 RM-5 RM-5 RM-5 B3-1 RS-3 RT-4 RS-3 RM-5 B3-3 RM-5 B3-3 RM-5 RM-5 RM-5 RM-5 RM-5 RM-5 RM-5 RM-5 | 3 GRAND BOULEVARD 3 GRAND BOULEVARD 3 GRAND BOULEVARD 3 WASHINGTON PARK 3 FULLER PARK 3 GRAND BOULEVARD 3 GRAND BOULEVARD 3 DOUGLAS 3 FULLER PARK 3 GRAND BOULEVARD 3 FULLER PARK 3 GRAND BOULEVARD 3 GRAND BOULEVARD 3 GRAND BOULEVARD 4 GRAND BOULEVARD 5 GRAND BOULEVARD 5 GRAND BOULEVARD 6 GRAND BOULEVARD 7 GRAND BOULEVAR | Partially Verified Partially Verified Unverified Unveri | |
| 20-03-123-018-0000 20-03-03-019-0000 20-16-206-054-0000 20-16-206-054-0000 20-04-201-017-0000 20-03-104-006-0000 20-03-407-037-0000 17-34-306-032-0000 17-34-306-033-0000 17-34-306-033-0000 17-34-306-039-0000 17-34-306-039-0000 17-34-306-039-0000 20-04-403-005-0000 20-04-403-005-0000 20-04-403-005-0000 20-01-121-018-0000 20-10-121-018-0000 20-10-121-018-0000 20-10-306-027-0000 20-10-306-027-0000 20-10-306-027-0000 20-10-105-0000 20-10-105-00000 20-10-105-0000 20-10-105-0000 20-10-105-0000 20-10-105-0000 20-10-105-0000 20-10-105-0000 20-10-105-0000 20-10-105-0000 20-10-105-0000 20-10-105-0000 20-10-105-0000 20-10-105-0000 20-10-105-0000 20-10-105-0000 20-10-105-0000 20-10-105-0000 20-10-105-00000 20-10-105-0000 20-10-105-0000 20-10-105-0000 20-10-105-0000 20-10-105-0000 20-10-105-0000 20-10-105-0000 20-10-105-0000 20-10-105-0000 20-10-105-0000 | 4247 S CALUMET AVE 4322 S PRAIRIE AVE 344 W 56TH PL 526 S LAFAYETTE AVE 3940 S WELLS ST 307 E PERSHING RD 4436 S VINICENNES AVE 29 E 36TH PL 3656 S WABASH AVE 3660 S WABASH AVE 3660 S WABASH AVE 10 E 37TH ST 3651 S INDIANA AVE 215 W 43RD ST 4319 S WELLS ST 542 E 44TH PL 4734 S PRINCETON AVE 209 E 36TH ST 5037 S INDIANA AVE 5131 S CALUMET AVE 350 W GARFIELD BLVD 5422 S MICHIGAN AVE 315 W 48TH PL 5011 S SHELDS AVE 4810 S WABASH AVE 318 E 49TH ST 5213 S WABASH AVE 5188 S MICHIGAN AVE 5196 S AVBASH AVE 5188 S MICHIGAN AVE 5196 S AVBASH AVE 5188 S MICHIGAN AVE 5196 S AVBASH AVE 5196 S AVBASH AVE 5196 S AVBASH AVE 5191 S GARFIELD BLVD 5511 S UNION AVE 5511 S UNION AVE | Owned by City | RM-5 RM-5 RS-3 RS-3 RS-3 RT-4 B3-3 RM-5 RM-5 RM-5 RM-5 RM-5 RM-5 RM-5 RM-5 | 3 GRAND BOULEVARD 3 GRAND BOULEVARD 3 ENGLEWOOD 3 WASHINGTON PARK 3 FULLER PARK 3 GRAND BOULEVARD 3 GRAND BOULEVARD 3 GRAND BOULEVARD 3 DOUGLAS 3 FULLER PARK 3 FULLER PARK 3 GRAND BOULEVARD 3 GRAND BOULEVARD 3 WASHINGTON PARK 3 WASHINGTON PARK 3 WASHINGTON PARK 3 WASHINGTON PARK 3 FULLER PARK 3 FULLER PARK 3 GRAND BOULEVARD 3 FULLER PARK 3 GRAND BOULEVARD 3 WASHINGTON PARK 3 WASHINGTON PARK 3 WASHINGTON PARK 3 NEW CITY 3 WASHINGTON PARK | Partially Verified Partially Verified Unverified Unveri | |
| 20-03-123-018-0000 20-03-03-019-0000 20-16-206-054-0000 20-16-206-054-0000 20-03-104-006-0000 20-03-104-006-0000 20-03-407-037-0000 17-34-306-032-0000 17-34-306-033-0000 17-34-306-033-0000 17-34-306-033-0000 17-34-306-039-0000 17-34-306-039-0000 17-34-306-039-0000 17-34-306-039-0000 17-34-309-04-0000 20-04-03-005-0000 20-04-03-005-0000 20-04-03-005-0000 20-10-121-018-0000 20-10-121-018-0000 20-10-306-022-0000 20-10-306-022-0000 20-10-307-013-0000 20-10-309-054-0000 20-10-309-054-0000 20-10-309-054-0000 20-10-301-038-0000 20-10-301-038-0000 20-10-301-038-0000 20-10-301-038-0000 20-10-301-038-0000 20-10-301-038-0000 20-10-301-038-0000 20-10-301-038-0000 20-10-301-038-0000 20-10-301-038-0000 20-10-301-038-0000 20-10-301-038-0000 20-10-301-038-0000 20-10-314-001-0000 20-10-314-001-0000 20-10-314-001-0000 20-10-314-001-0000 20-10-314-001-0000 20-10-314-001-0000 20-10-314-001-0000 20-10-314-001-0000 | 4247 S CALUMET AVE 4322 S PRAIRIE AVE 344 W 56TH PL 5266 S LAFAYETTE AVE 3940 S WELLS ST 307 E PERSHING RD 4436 S VINCENNES AVE 29 E 36TH PL 3656 S WABASH AVE 3660 S WABASH AVE 3660 S WABASH AVE 10 E 37TH ST 3651 S INDIANA AVE 215 W 43RD ST 4319 S WELLS ST 542 E 44TH PL 4734 S PRINCETON AVE 209 E 50TH ST 5037 S INDIANA AVE 5131 S CALUMET AVE 5213 S CALUMET AVE 5213 S CALUMET AVE 5345 S STATE ST 4711 S CALUMET AVE 350 W GARFIELD BLVD 5422 S MICHIGAN AVE 315 W 48TH PL 5011 S SHIELDS AVE 318 E 49TH ST 5213 S WABASH AVE 318 E 49TH ST 5213 S WABASH AVE 318 E AGRIFLED BLVD 5351 S WABASH AVE 5168 S MICHIGAN AVE 5168 S MICHIGAN AVE 517 S WABASH AVE 518 S WABASH AVE 519 S GARFIELD BLVD 5351 S UNION AVE 5111 S INDIANA AVE 5115 S INDIANA AVE 5115 S UNION AVE | Owned by City | RM-5 RM-5 RM-5 RS-3 RS-3 RT-4 B3-3 RM-5 RM-5 RM-5 RM-5 RM-5 RM-5 B3-1 RS-3 RT-4 RS-3 RM-5 B3-3 RM-5 B3-3 RM-5 RM-5 RM-5 RM-5 RM-5 RM-5 RM-5 RM-5 | 3 GRAND BOULEVARD 3 GRAND BOULEVARD 3 ENGLEWOOD 3 WASHINGTON PARK 3 FULLER PARK 3 GRAND BOULEVARD 3 GRAND BOULEVARD 3 DOUGLAS 3 PULLER PARK 3 FULLER PARK 3 GRAND BOULEVARD 3 GRAND BOULEVARD 3 WASHINGTON PARK 3 WASHINGTON PARK 3 WASHINGTON PARK 3 FULLER PARK 3 GRAND BOULEVARD 3 WASHINGTON PARK | Partially Verified Partially Verified Unverified Unveri | |
| 20-03-123-018-0000 20-03-03-019-0000 20-16-206-054-0000 20-16-206-054-0000 20-04-201-017-0000 20-03-104-006-0000 20-03-407-037-0000 17-34-306-032-0000 17-34-306-033-0000 17-34-306-033-0000 17-34-306-035-0000 17-34-306-046-0000 20-04-03-005-0000 20-03-408-027-0000 20-03-408-027-0000 20-03-408-027-0000 20-10-121-018-0000 20-10-121-018-0000 20-10-307-018-0000 20-10-307-018-0000 20-10-308-0000 20-10-308-0000 20-10-308-0000 20-10-308-0000 20-10-308-0000 20-10-308-0000 20-10-308-0000 20-10-308-0000 20-10-308-0000 20-10-308-0000 20-10-308-0000 20-10-308-0000 20-10-308-0000 20-10-308-0000 20-10-308-0000 20-10-308-0000 20-10-308-0000 20-10-308-0000 20-10-308-0000 20-10-308-0000 20-10-308-0000 20-10-308-0000 20-10-308-0000 20-10-308-0000 20-10-308-0000 20-10-318-002-0000 20-10-318-002-0000 20-10-318-002-0000 20-10-304-038-0000 20-10-304-038-0000 20-10-304-038-0000 20-10-304-038-0000 20-10-304-038-0000 20-10-304-038-0000 | 4247 S CALUMET AVE 4322 S PRAIRIE AVE 4342 S PRAIRIE AVE 344 W 56TH PL 5526 S LAFAYETTE AVE 3940 S WELLS ST 307 E PERSHING RD 4436 S VINCENNES AVE 29 E 36TH PL 3666 S WABASH AVE 3666 S WABASH AVE 3666 S WABASH AVE 10 E 37TH ST 3651 S INDIANA AVE 215 W 43RD ST 4319 S WELLS ST 542 E 44TH PL 4734 S PRINCETON AVE 209 E 50TH ST 5037 S INDIANA AVE 5131 S CALUMET AVE 5345 S STATE ST 4711 S CALUMET AVE 5345 S STATE ST 5471 S AWBASH AVE 5188 S MICHIGAN AVE 5118 S WABASH AVE 5168 S MICHIGAN AVE 5118 S MICHIGAN AVE 5118 INDIANA AVE 5124 S PRAIRIE AVE | Owned by City | RM-5 RM-5 RS-3 RS-3 RT-4 B3-3 RM-5 RM-5 RM-5 RM-5 RM-5 RM-5 B3-1 RS-3 RT-4 RS-3 RT-4 RS-3 RM-5 B3-3 RM-5 RM-5 RM-5 RM-5 RM-5 RM-5 RM-5 RM-5 | 3 GRAND BOULEVARD 3 GRAND BOULEVARD 3 GRAND BOULEVARD 3 FULLER PARK 3 FULLER PARK 3 DOUGLAS 3 FULLER PARK 3 GRAND BOULEVARD 4 GRAND BOULEVARD 5 GRAND BOULEVARD 5 GRAND BOULEVARD 6 GRAND BOULEVARD 7 GRAND BO | Partially Verified Partially Verified Unverified Unveri | |
| 20-03-123-018-0000 20-03-03-019-0000 20-16-206-054-0000 20-16-206-054-0000 20-04-201-017-0000 20-03-104-006-0000 20-03-407-037-0000 17-34-306-032-0000 17-34-306-033-0000 17-34-306-033-0000 17-34-306-033-0000 17-34-306-033-0000 17-34-306-033-0000 17-34-306-033-0000 17-34-306-033-0000 17-34-309-0000 20-04-030-0000 20-04-030-0000 20-04-030-0000 20-01-121-005-0000 20-10-121-018-0000 20-10-306-027-0000 20-10-306-027-0000 20-10-306-027-0000 20-10-307-013-0000 20-10-307-013-0000 20-10-307-013-0000 20-10-308-027-0000 20-10-308-027-0000 20-10-308-027-0000 20-10-308-038-0000 20-10-310-048-0000 20-10-310-048-0000 20-10-311-048-0000 20-10-311-048-0000 20-10-311-048-0000 20-10-311-048-0000 20-10-314-048-0000 20-10-314-048-0000 20-10-314-048-0000 20-10-314-048-0000 20-10-314-048-0000 20-10-314-048-0000 20-10-314-048-0000 20-10-314-048-0000 20-10-314-048-0000 20-10-305-005-0000 | 4247 S CALUMET AVE 4322 S PRAIRIE AVE 344 W 56TH PL 526 S LAFAYETTE AVE 3940 S WELLS ST 307 E PERSHING RD 4436 S VINCENNES AVE 29 E 36TH PL 3656 S WABASH AVE 3660 S WABASH AVE 3660 S WABASH AVE 10 E 37TH ST 3651 S INDIANA AVE 215 W 43RD ST 4319 S WELLS ST 542 E 44TH PL 4734 S PRINCETON AVE 209 E 36TH ST 5037 S INDIANA AVE 5131 S CALUMET AVE 350 W GARFIELD BLVD 5422 S MICHIGAN AVE 315 W 48TH PL 5011 S SHELDS AVE 4810 S WABASH AVE 318 E 49TH ST 5213 S WABASH AVE 518 E 49TH ST 5213 S WABASH AVE 518 S MICHIGAN AVE 519 G GARFIELD BLVD 5515 S WABASH AVE 518 E 49TH ST 5213 S WABASH AVE 519 G GARFIELD BLVD 5515 S WABASH AVE 5115 R JUNION AVE 5115 INDIANA AVE 5125 S PRAIRIE AVE 5121 S PRAIRIE AVE | Owned by City | RM-5 RM-5 RS-3 RS-3 RS-3 RT-4 B3-3 RM-5 RM-5 RM-5 RM-5 RM-5 RM-5 RM-5 RM-5 | 3 GRAND BOULEVARD 3 GRAND BOULEVARD 3 ENGLEWOOD 3 WASHINGTON PARK 3 FULLER PARK 3 GRAND BOULEVARD 3 GRAND BOULEVARD 3 GRAND BOULEVARD 3 DOUGLAS 3 FULLER PARK 3 FULLER PARK 3 GRAND BOULEVARD 3 GRAND BOULEVARD 4 SULLER PARK 3 WASHINGTON PARK 4 WASHINGTON PARK 5 WASHINGTON PARK 6 GRAND BOULEVARD 6 GRAND BOULEVARD 7 FULLER PARK 7 FULLER PARK 7 FULLER PARK 7 WASHINGTON PARK | Partially Verified Partially Verified Unverified Unveri | |
| 20-03-123-018-0000 20-03-03-019-0000 20-16-206-054-0000 20-16-206-054-0000 20-03-104-006-0000 20-03-104-006-0000 20-03-407-037-0000 17-34-306-032-0000 17-34-306-032-0000 17-34-306-033-0000 17-34-306-033-0000 17-34-306-038-0000 17-34-306-038-0000 17-34-306-038-0000 17-34-306-038-0000 17-34-309-04-09-000 20-04-03-005-0000 20-04-03-005-0000 20-04-03-005-0000 20-10-121-018-0000 20-10-121-018-0000 20-10-307-013-0000 20-10-307-013-0000 20-10-307-013-0000 20-10-308-005-0000 20-10-308-005-0000 20-10-308-005-0000 20-10-308-005-0000 20-10-308-005-0000 20-10-308-005-0000 20-10-301-048-0000 20-10-301-048-0000 20-10-301-048-0000 20-10-301-048-0000 20-10-301-048-0000 20-10-301-048-0000 20-10-314-004-0000 20-10-314-004-0000 20-10-314-004-0000 20-10-305-005-00000 20-10-305-005-00000 20-10-305-005-00000 20-10-305-005-00000 20-10-305-005-00000 20-10-305-005-00000 | 4247 S CALUMET AVE 4322 S PRAIRIE AVE 344 W 56TH PL 5266 S LAFAYETTE AVE 3940 S WELLS ST 307 E PERSHING RD 4436 S VINCENNES AVE 29 E 36TH PL 3656 S WABASH AVE 3660 S WABASH AVE 3660 S WABASH AVE 10 E 37TH ST 3651 S INDIANA AVE 215 W 43RD ST 4319 S WELLS ST 542 E 44TH PL 4734 S PRINCETON AVE 209 E 50TH ST 5037 S INDIANA AVE 5131 S CALUMET AVE 5131 S CALUMET AVE 5345 S STATE ST 4711 S CALUMET AVE 350 W GARFIELD BLVD 5422 S MICHIGAN AVE 315 W 48RH PL 5011 S SHELDS AVE 4810 S WABASH AVE 318 E 49TH ST 5213 S WABASH AVE 318 S AGRIFIELD BLVD 5351 S LUNION AVE 5141 S INDIANA AVE 5145 S WABASH AVE 5145 S WABASH AVE 5145 S WABASH AVE 5141 S INDIANA AVE 5155 S PRAIRIE AVE 5143 S PRAIRIE AVE | Owned by City | RM-5 RM-5 RM-5 RS-3 RS-3 RT-4 B3-3 RM-5 RM-5 RM-5 RM-5 RM-5 RM-5 B3-1 RS-3 RT-4 RS-3 RM-5 B3-3 RT-4 RS-3 RM-5 RM-5 RM-5 RM-5 RM-5 RM-5 RM-5 RM-5 | 3 GRAND BOULEVARD 3 GRAND BOULEVARD 3 ENGLEWOOD 3 WASHINGTON PARK 3 FULLER PARK 3 GRAND BOULEVARD 3 GRAND BOULEVARD 3 DOUGLAS 3 FULLER PARK 3 FULLER PARK 3 GRAND BOULEVARD 3 GRAND BOULEVARD 3 WASHINGTON PARK 3 WASHINGTON PARK 3 WASHINGTON PARK 3 GRAND BOULEVARD 3 FULLER PARK 3 GRAND BOULEVARD 3 FULLER PARK 3 GRAND BOULEVARD 3 FULLER PARK 3 GRAND BOULEVARD 3 GRAND BOULEVARD 3 GRAND BOULEVARD 3 GRAND BOULEVARD 3 WASHINGTON PARK 3 GRAND BOULEVARD 3 WASHINGTON PARK 3 WASHINGTON PARK 3 GRAND BOULEVARD 3 WASHINGTON PARK 3 GRAND BOULEVARD | Partially Verified Partially Verified Unverified Unveri | |
| 20-03-123-018-0000 20-03-03-019-0000 20-16-206-054-0000 20-16-206-054-0000 20-04-201-017-0000 20-03-104-006-0000 20-03-407-037-0000 17-34-306-032-0000 17-34-306-033-0000 17-34-306-033-0000 17-34-306-033-0000 17-34-306-033-0000 17-34-306-033-0000 17-34-306-033-0000 17-34-306-033-0000 17-34-309-0000 20-04-030-0000 20-04-030-0000 20-04-030-0000 20-01-121-005-0000 20-10-121-018-0000 20-10-306-027-0000 20-10-306-027-0000 20-10-306-027-0000 20-10-307-013-0000 20-10-307-013-0000 20-10-307-013-0000 20-10-308-027-0000 20-10-308-027-0000 20-10-308-027-0000 20-10-308-038-0000 20-10-310-048-0000 20-10-310-048-0000 20-10-311-048-0000 20-10-311-048-0000 20-10-311-048-0000 20-10-311-048-0000 20-10-314-048-0000 20-10-314-048-0000 20-10-314-048-0000 20-10-314-048-0000 20-10-314-048-0000 20-10-314-048-0000 20-10-314-048-0000 20-10-314-048-0000 20-10-314-048-0000 20-10-305-005-0000 | 4247 S CALUMET AVE 4322 S PRAIRIE AVE 344 W 56TH PL 526 S LAFAYETTE AVE 3940 S WELLS ST 307 E PERSHING RD 4436 S VINCENNES AVE 29 E 36TH PL 3656 S WABASH AVE 3660 S WABASH AVE 3660 S WABASH AVE 10 E 37TH ST 3651 S INDIANA AVE 215 W 43RD ST 4319 S WELLS ST 542 E 44TH PL 4734 S PRINCETON AVE 209 E 36TH ST 5037 S INDIANA AVE 5131 S CALUMET AVE 350 W GARFIELD BLVD 5422 S MICHIGAN AVE 315 W 48TH PL 5011 S SHELDS AVE 4810 S WABASH AVE 318 E 49TH ST 5213 S WABASH AVE 518 E 49TH ST 5213 S WABASH AVE 518 S MICHIGAN AVE 519 G GARFIELD BLVD 5515 S WABASH AVE 518 E 49TH ST 5213 S WABASH AVE 519 G GARFIELD BLVD 5515 S WABASH AVE 5115 R JUNION AVE 5115 INDIANA AVE 5125 S PRAIRIE AVE 5121 S PRAIRIE AVE | Owned by City | RM-5 RM-5 RS-3 RS-3 RS-3 RT-4 B3-3 RM-5 RM-5 RM-5 RM-5 RM-5 RM-5 RM-5 RM-5 | 3 GRAND BOULEVARD 3 GRAND BOULEVARD 3 ENGLEWOOD 3 WASHINGTON PARK 3 FULLER PARK 3 GRAND BOULEVARD 3 GRAND BOULEVARD 3 GRAND BOULEVARD 3 DOUGLAS 3 FULLER PARK 3 FULLER PARK 3 GRAND BOULEVARD 3 GRAND BOULEVARD 4 SULLER PARK 3 WASHINGTON PARK 4 WASHINGTON PARK 5 WASHINGTON PARK 6 GRAND BOULEVARD 6 GRAND BOULEVARD 7 FULLER PARK 7 FULLER PARK 7 FULLER PARK 7 WASHINGTON PARK | Partially Verified Partially Verified Unverified Unveri | |
| 20-03-123-018-0000 20-03-03-019-0000 20-16-206-054-0000 20-16-206-054-0000 20-04-201-017-0000 20-03-104-006-0000 20-03-104-006-0000 20-03-407-037-0000 17-34-306-032-0000 17-34-306-033-0000 17-34-306-033-0000 17-34-306-035-0000 17-34-306-046-0000 20-03-408-030-0000 20-03-408-030-0000 20-03-408-030-0000 20-03-408-030-0000 20-03-408-030-0000 20-10-121-018-0000 20-10-121-018-0000 20-10-306-007-0000 20-10-307-018-0000 20-10-309-018-0000 20-10-309-218-005-0000 20-10-10-0000 20-10-10-0000 20-10-110-020000 20-10-110-020000 20-10-110-020000 20-10-110-030-0000 20-10-110-030-0000 20-10-110-030-0000 20-10-110-030-0000 20-10-110-030-0000 20-10-110-030-0000 20-10-110-030-0000 20-10-110-030-0000 20-10-110-030-0000 20-10-110-030-0000 20-10-314-00000 20-10-314-00000 20-10-314-00000 20-10-305-000000 20-10-305-0000000 20-10-305-0000000 20-10-305-00000000 20-10-305-0000000000000000000000000000000 | 4247 S CALUMET AVE 4322 S PRAIRIE AVE 4322 S PRAIRIE AVE 3344 W 56TH PL 5526 S LAFAYETTE AVE 3940 S WELLS ST 307 E PERSHING RD 4436 S VINCENNES AVE 29 E 36TH PL 3666 S WABASH AVE 3666 S WABASH AVE 3666 S WABASH AVE 10 E 37TH ST 3651 S INDIANA AVE 215 W 43RD ST 4319 S WELLS ST 542 E 44TH PL 4734 S PRINCETON AVE 209 E 50TH ST 5037 S INDIANA AVE 5131 S CALUMET AVE 5345 S STATE ST 4711 S CALUMET AVE 5345 S STATE ST 542 E ANGHIGAN AVE 315 W ABASH AVE 315 W ABASH AVE 315 W ABASH AVE 5118 S MICHIGAN AVE 5118 S MICHIGAN AVE 5118 INDIANA AVE 5113 S PRAIRIE AVE 5133 S PRAIRIE AVE | Owned by City | RM-5 RM-5 RS-3 RS-3 RS-3 RT-4 B3-3 RM-5 RM-5 RM-5 RM-5 RM-5 RM-5 B3-1 RS-3 RT-4 RS-3 RM-5 B3-3 RM-5 B3-3 RM-5 RM-5 RM-5 RM-5 RM-5 RM-5 RM-5 RM-5 | 3 GRAND BOULEVARD 3 GRAND BOULEVARD 3 GRAND BOULEVARD 3 FULLER PARK 3 FULLER PARK 3 DOUGLAS 3 FULLER PARK 3 GRAND BOULEVARD 3 WASHINGTON PARK 3 WASHINGTON PARK 3 WASHINGTON PARK 3 WASHINGTON PARK 3 FULLER PARK 3 GRAND BOULEVARD 3 GRAND BOULEVARD 3 GRAND BOULEVARD 3 GRAND BOULEVARD 3 WASHINGTON PARK | Partially Verified Partially Verified Unverified | |
| 20-03-123-018-0000 20-03-03-019-0000 20-16-206-054-0000 20-16-206-054-0000 20-04-201-017-0000 20-03-104-006-0000 20-03-407-037-0000 17-34-306-032-0000 17-34-306-033-0000 17-34-306-033-0000 17-34-306-033-0000 17-34-306-033-0000 17-34-306-033-0000 17-34-309-0000 20-04-403-005-0000 20-04-403-005-0000 20-04-403-005-0000 20-04-403-005-0000 20-10-121-005-0000 20-10-121-018-0000 20-10-306-007-0000 20-10-306-007-0000 20-10-306-007-0000 20-10-306-007-0000 20-10-306-007-0000 20-10-307-013-0000 20-10-307-013-0000 20-10-307-013-0000 20-10-301-0308-0000 20-10-301-0308-0000 20-10-301-0308-0000 20-10-301-0308-0000 20-10-301-0308-0000 20-10-301-0308-0000 20-10-301-0308-0000 20-10-301-0308-0000 20-10-301-0308-0000 20-10-301-0308-0000 20-10-305-005-0000 20-10-305-005-0000 20-10-305-005-0000 20-10-305-005-0000 20-10-305-005-0000 20-10-305-005-0000 20-10-305-005-0000 20-10-305-005-0000 20-10-305-005-00000 20-10-305-005-00000 20-10-305-005-00000 20-10-305-005-000000 20-10-305-005-00000 20-10-305-005-00000 20-10-305-005-00000 | 4247 S CALUMET AVE 4322 S PRAIRIE AVE 344 W 56TH PL 526 S LAFAYETTE AVE 3940 S WELLS ST 307 E PERSHING RD 4436 S VINCENNES AVE 29 E 36TH PL 3656 S WABASH AVE 3660 S WABASH AVE 3660 S WABASH AVE 10 E 37TH ST 3651 S INDIANA AVE 215 W 43RD ST 4319 S WELLS ST 542 E 44TH PL 5037 S INDIANA AVE 5037 S INDIANA AVE 5131 S CALUMET AVE 5037 S INDIANA AVE 5131 S CALUMET AVE 5131 S WABASH AVE 5131 S WABASH AVE 5131 S WABASH AVE 5131 S WABASH AVE 5131 S INDIANA AVE 5132 S WABASH AVE 5133 S WABASH AVE 5133 S PRAIRIE AVE 5133 S PRAIRIE AVE 5133 S PRAIRIE AVE 5133 S PRAIRIE AVE | Owned by City | RM-5 RM-5 RS-3 RS-3 RS-3 RT-4 B3-3 RM-5 RM-5 RM-5 RM-5 RM-5 RM-5 RM-5 RM-5 | 3 GRAND BOULEVARD 3 GRAND BOULEVARD 3 ENGLEWOOD 3 WASHINGTON PARK 3 FULLER PARK 3 GRAND BOULEVARD 3 GRAND BOULEVARD 3 DOUGLAS 3 FULLER PARK 3 FULLER PARK 3 GRAND BOULEVARD 3 GRAND BOULEVARD 3 GRAND BOULEVARD 4 WASHINGTON PARK 5 WASHINGTON PARK 5 WASHINGTON PARK 6 GRAND BOULEVARD 7 FULLER PARK 7 FULLER PARK 7 FULLER PARK 7 FULLER PARK 8 GRAND BOULEVARD 9 GRAND BOULEVARD 9 GRAND BOULEVARD 10 GRAND BOULEVARD 11 GRAND BOULEVARD 12 WASHINGTON PARK 13 WASHINGTON PARK 14 WASHINGTON PARK 15 WASHINGTON PARK 16 WASHINGTON PARK 17 WASHINGTON PARK 18 WASHINGTON PARK 1 | Partially Verified Partially Verified Unverified Unveri | |
| 20-03-123-018-0000 20-03-03-019-0000 20-16-206-054-0000 20-16-206-054-0000 20-03-104-006-0000 20-03-104-006-0000 20-03-407-037-0000 17-34-306-032-0000 17-34-306-032-0000 17-34-306-033-0000 17-34-306-033-0000 17-34-306-038-0000 17-34-306-038-0000 17-34-306-038-0000 17-34-306-038-0000 17-34-309-04-09-0000 20-04-03-008-0000 20-04-03-008-0000 20-03-408-027-0000 20-10-121-018-0000 20-10-121-018-0000 20-10-307-013-0000 20-10-307-013-0000 20-10-307-013-0000 20-10-308-010-308-0000 20-10-308-010-308-0000 20-10-308-010-308-0000 20-10-308-010-308-0000 20-10-308-010-308-0000 20-10-308-010-308-0000 20-10-308-010-308-0000 20-10-314-004-0000 20-10-314-004-0000 20-10-314-004-0000 20-10-314-004-0000 20-10-315-008-0000 20-10-308-008-0000 20-10-308-008-0000 20-10-308-008-0000 20-10-308-008-0000 20-10-308-008-0000 20-10-308-008-0000 20-10-308-008-0000 20-10-308-008-0000 20-10-308-008-0000 20-10-308-008-0000 20-10-308-008-0000 20-10-308-008-0000 20-10-308-008-0000 20-10-308-008-0000 20-10-308-008-0000 20-10-308-008-0000 20-10-308-008-0000 20-10-308-008-0000 20-10-308-008-0000 20-10-308-008-0000 20-10-308-008-0000 20-10-308-008-0000 20-10-308-008-0000 20-10-308-008-0000 20-10-308-008-0000 20-10-308-008-0000 20-10-308-008-0000 20-10-308-008-0000 20-10-308-008-0000 20-10-308-008-0000 20-10-308-008-0000 20-10-308-008-0000 20-10-308-008-0000 20-10-308-008-0000 20-10-308-008-0000 20-10-308-008-0000 20-10-308-008-0000 20-10-308-008-0000 20-10-308-008-0000 20-10-308-008-0000 20-10-308-008-0000 20-10-308-008-0000 20-10-308-008-0000 20-10-308-008-0000 20-10-308-008-0000 20-10-308-008-0000 20-10-308-008-0000 20-10-308-008-0000 20-10-308-008-0000 20-10-308-008-0000 20-10-308-008-0000 20-10-308-008-0000 20-10-308-008-0000 20-10-308-008-0000 20-10-308-008-0000 20-10-308-008-0000 20-10-308-008-0000 20-10-308-008-0000 20-10-308-008-0000 20-10-308-008-0000 | 4247 S CALUMET AVE 4322 S PRAIRIE AVE 344 W 56TH PL 5265 LAFAYETTE AVE 3940 S WELLS ST 307 E PERSHING RD 4436 S VINCENNES AVE 29 E 36TH PL 3656 S WABASH AVE 3660 S WABASH AVE 3660 S WABASH AVE 10 E 37TH ST 3651 S INDIANA AVE 215 W 43RD ST 4319 S WELLS ST 542 E 44TH PL 4734 S PRINCETON AVE 209 E 50TH ST 5037 S INDIANA AVE 5131 S CALUMET AVE 5131 S CALUMET AVE 5345 S STATE ST 4711 S CALUMET AVE 350 W GARFIELD BLVD 5422 S MICHIGAN AVE 315 W 48TH PL 5011 S SHELDS AVE 4810 S WABASH AVE 315 W ABASH AVE 315 S WABASH AVE 315 S S WABASH AVE 5135 S WABASH AVE 5141 S INDIANA AVE 515 S WABASH AVE 5141 S INDIANA AVE 515 S WABASH AVE 515 S WABASH AVE 5168 S MICHIGAN AVE 517 S WABASH AVE 518 S WABRIELD BLVD 5351 S UNION AVE 517 S PRAIRIE AVE 517 S PRAIRIE AVE 517 S PRAIRIE AVE 517 S PRAIRIE AVE | Owned by City | RM-5 RM-5 RM-5 RS-3 RS-3 RT-4 B3-3 RM-5 RM-5 RM-5 RM-5 RM-5 RM-5 B3-1 RS-3 RT-4 RS-3 RM-5 B3-3 RT-4 RS-3 RM-5 RM-5 RM-5 RM-5 RM-5 RM-5 RM-5 RM-5 | 3 GRAND BOULEVARD 3 GRAND BOULEVARD 3 GRAND BOULEVARD 3 WASHINGTON PARK 3 FULLER PARK 3 DOUGLAS 3 FULLER PARK 3 FULLER PARK 3 GRAND BOULEVARD 3 GRAND BOULEVARD 3 GRAND BOULEVARD 3 WASHINGTON PARK 3 WASHINGTON PARK 3 WASHINGTON PARK 3 WASHINGTON PARK 3 FULLER PARK 3 WASHINGTON PARK 3 GRAND BOULEVARD | Partially Verified Partially Verified Unverified Unveri | |
| 20-03-123-018-0000 20-03-03-019-0000 20-16-206-054-0000 20-16-206-054-0000 20-04-201-017-0000 20-03-104-006-0000 20-03-107-0000 21-03-104-006-0000 21-03-106-03-0000 21-33-306-033-0000 21-33-306-033-0000 21-33-306-033-0000 21-33-306-033-0000 21-33-306-035-0000 20-04-403-005-0000 20-04-403-005-0000 20-03-408-027-0000 20-03-408-027-0000 20-10-121-018-0000 20-10-121-018-0000 20-10-307-013-0000 20-10-307-013-0000 20-10-309-015-0000 20-10-309-015-0000 20-10-106-0021-0000 20-10-106-0021-0000 20-10-110-029-0000 20-10-110-029-0000 20-10-131-031-03000 20-10-311-034-03000 20-10-311-034-03000 20-10-311-034-03000 20-10-311-034-03000 20-10-311-034-03000 20-10-311-034-03000 20-10-311-034-038-0000 20-10-311-034-038-0000 20-10-305-005-0000 20-10-305-005-0000 20-10-305-005-0000 20-10-305-005-0000 20-10-305-005-0000 20-10-305-005-0000 20-10-305-005-0000 20-10-305-005-0000 20-10-305-005-0000 20-10-305-005-0000 20-10-305-005-0000 20-10-305-005-0000 20-10-305-005-0000 20-10-305-005-0000 20-10-305-005-0000 20-10-316-0000 20-00-316-030-0000 20-00-316-030-0000 | 4247 S CALUMET AVE 4322 S PRAIRIE AVE 344 W 56TH PL 5256 S LAFAYETTE AVE 3940 S WELLS ST 307 E PERSHING RD 4436 S VINCENNES AVE 29 E 36TH PL 3666 S WABASH AVE 3660 S WABASH AVE 3660 S WABASH AVE 10 E 37TH ST 3651 S INDIANA AVE 215 W 43RD ST 4319 S WELLS ST 542 E 44TH PL 4734 S PRINCETON AVE 209 E 50TH ST 5037 S INDIANA AVE 5131 S CALUMET AVE 5345 S STATE ST 4711 S CALUMET AVE 5345 S STATE ST 4711 S CALUMET AVE 350 W GARFIELD BLVD 5422 S MICHIGAN AVE 315 W 48RH PL 5011 S SHIELDS AVE 4810 S WABASH AVE 318 E 49TH ST 513 S WABASH AVE 5168 S MICHIGAN AVE 5129 E GARFIELD BLVD 5351 S UNION AVE 5118 S INDIANA AVE 5129 S PRAIRIE AVE 5143 S PRAIRIE AVE 5143 S PRAIRIE AVE 5143 S PRAIRIE AVE 5143 S PRAIRIE AVE 5145 S PRAIRIE AVE 5145 S PRAIRIE AVE 5215 S PRAIRIE AVE | Owned by City | RM-5 RM-5 RM-5 RS-3 RS-3 RT-4 B3-3 RM-5 RM-5 RM-5 RM-5 RM-5 RM-5 B3-1 RS-3 RT-4 RS-3 RM-5 B3-1 RS-3 RT-4 RS-3 RT-4 RM-5 RM-5 RM-5 RM-5 RM-5 RM-5 RM-5 RM-5 | 3 GRAND BOULEVARD 3 GRAND BOULEVARD 3 GRAND BOULEVARD 3 ENGLEWOOD 3 WASHINGTON PARK 3 FULLER PARK 3 GRAND BOULEVARD 3 DOUGLAS 3 FULLER PARK 3 GRAND BOULEVARD 4 GRAND BOULEVARD 5 GRAND BOULEVARD 5 GRAND BOULEVARD 6 GRAND BOULEVARD 7 GRAND BOULEVARD | Partially Verified Partially Verified Unverified Unveri | |
| 20-03-123-018-0000 20-03-03-019-0000 20-16-206-054-0000 20-16-206-054-0000 20-04-201-017-0000 20-03-104-006-0000 20-03-107-0000 21-03-107-0000 21-03-108-0000 21-03-108-03-0000 21-03-108-03-0000 21-03-108-03-0000 21-03-108-03-0000 21-03-108-03-0000 20-03-108-03-0000 20-03-108-0000 20-03-108-0000 20-03-108-0000 20-10-121-018-0000 20-10-121-018-0000 20-10-130-0000 20-10-130-0000 20-10-131-0000 20-10-131-0000 20-10-131-0000 20-10-131-0000 20-10-131-0000 20-10-131-0000 20-10-131-0000 20-10-131-0000 20-10-131-0000 20-10-131-039-0000 20-10-131-039-0000 20-10-131-039-0000 20-10-131-039-0000 20-10-131-039-0000 20-10-131-039-0000 20-10-301-038-0000 20-10-301-038-0000 20-10-301-038-0000 20-10-301-038-0000 20-10-301-038-0000 20-10-301-034-038-0000 20-10-305-008-0000 20-10-305-008-0000 20-10-305-008-0000 20-10-305-008-0000 20-10-305-008-0000 20-03-316-030-0000 20-03-316-030-0000 20-03-316-030-0000 20-03-316-030-0000 20-03-316-030-0000 20-03-316-030-0000 20-03-316-030-0000 20-03-316-030-0000 20-03-316-030-0000 20-03-316-030-0000 20-03-316-030-0000 20-03-222-072-0000 | 4247 S CALUMET AVE 4322 S PRAIRIE AVE 344 W 56TH PL 526 S LAFAYETTE AVE 3940 S WELLS ST 307 E PERSHING RD 4436 S VINCENNES AVE 29 E 36TH PL 3656 S WABASH AVE 3660 S WABASH AVE 3660 S WABASH AVE 10 E 37TH ST 3651 S INDIANA AVE 215 W 43RD ST 4319 S WELLS ST 542 E 44TH PL 4734 S PRINCETON AVE 209 E 50TH ST 5037 S INDIANA AVE 5131 S CALUMET AVE 5138 S CHILIGAN 511 S SHELDS SVE 4810 S WABASH AVE 315 W 48TH PL 5011 S SHIELDS AVE 418 E 49TH ST 513 S WABASH AVE 518 S MICHIGAN AVE 519 E GARFIELD BLVD 5421 S INDION AVE 519 E GARFIELD BLVD 5415 S INDION AVE 519 F SARRIE AVE 519 S PARRIE AVE 5115 S PRAIRIE AVE 5143 S PRAIRIE AVE 5145 S PRAIRIE AVE 5145 S WELLS ST 5008 S WILLS ST | Owned by City Ow | RM-5 RM-5 RM-5 RS-3 RS-3 RT-4 B3-3 RM-5 RM-5 RM-5 RM-5 RM-5 RM-5 B3-1 RS-3 RT-4 RS-3 RM-5 B3-3 RM-5 B3-3 RM-5 RM-5 RM-5 RM-5 RM-5 RM-5 RM-5 RM-5 | 3 GRAND BOULEVARD 3 GRAND BOULEVARD 3 ENGLEWOOD 3 WASHINGTON PARK 3 FULLER PARK 3 GRAND BOULEVARD 3 GRAND BOULEVARD 3 GRAND BOULEVARD 3 DOUGLAS 3 FULLER PARK 3 FULLER PARK 3 GRAND BOULEVARD 3 GRAND BOULEVARD 3 GRAND BOULEVARD 3 WASHINGTON PARK 3 WASHINGTON PARK 3 WASHINGTON PARK 3 FULLER PARK 3 FULLER PARK 3 FULLER PARK 3 FULLER PARK 3 GRAND BOULEVARD 3 WASHINGTON PARK | Partially Verified Partially Verified Unverified | |
| 20-03-123-018-0000 20-03-03-019-0000 20-16-206-054-0000 20-16-206-054-0000 20-04-201-017-0000 20-03-104-006-0000 20-03-407-037-0000 17-34-306-032-0000 17-34-306-033-0000 17-34-306-033-0000 17-34-306-033-0000 17-34-306-039-0000 17-34-309-040-0000 20-04-403-005-0000 20-04-403-005-0000 20-04-403-005-0000 20-10-121-018-0000 20-10-121-018-0000 20-10-306-022-0000 20-10-306-022-0000 20-10-306-021-0000 20-10-306-021-0000 20-10-306-021-0000 20-10-306-021-0000 20-10-306-021-0000 20-10-306-021-0000 20-10-306-021-0000 20-10-306-021-0000 20-10-306-021-0000 20-10-306-021-0000 20-10-306-021-0000 20-10-306-005-0000 20-10-306-005-0000 20-10-306-005-0000 20-10-306-005-0000 20-10-306-005-0000 20-10-306-005-0000 20-10-305-005-0000 20-10-305-005-0000 20-10-305-005-0000 20-10-305-005-0000 20-10-305-005-0000 20-10-305-005-0000 20-10-305-005-0000 20-10-305-005-0000 20-10-305-005-0000 20-10-305-005-0000 20-10-305-005-0000 20-10-305-005-0000 20-10-305-005-0000 20-10-305-005-0000 20-10-305-005-0000 20-10-305-005-0000 20-10-305-005-0000 20-10-305-005-0000 20-10-305-005-0000 20-10-305-005-0000 20-10-305-005-0000 20-10-305-005-0000 20-10-305-005-0000 20-10-305-005-0000 20-10-305-005-0000 20-10-305-005-0000 20-10-305-005-0000 | 4247 S CALUMET AVE 4322 S PRAIRIE AVE 344 W 56TH PL 526 S LAFAYETTE AVE 3940 S WELLS ST 307 E PERSHING RD 4436 S VINCENNES AVE 29 E 36TH PL 3656 S WABASH AVE 3660 S WABASH AVE 3660 S WABASH AVE 10 E 37TH ST 3651 S INDIANA AVE 215 W 43RD ST 4319 S WELLS ST 542 E 44TH PL 4734 S PRINCETON AVE 209 E 50TH ST 5037 S INDIANA AVE 5131 S CALUMET AVE 5345 S TATE ST 4711 S CALUMET AVE 5345 S TATE ST 547 E 44TH PL 511 S SHELDS AVE 513 S CALUMET AVE 5131 S CALUMET AVE 5131 S CALUMET AVE 5131 S CALUMET AVE 5131 S WABASH AVE 315 W 48TH PL 5011 S SHIELDS AVE 4810 S WABASH AVE 318 E 49TH ST 513 S WABASH AVE 318 E 49TH ST 513 S WABASH AVE 513 S PRAIRIE AVE 513 S PRAIRIE AVE 513 S PRAIRIE AVE 5133 S PRAIRIE AVE 5143 S PRAIRIE AVE 5153 S PRAIRIE AVE 5143 S PRAIRIE AVE 5154 S WABASH AVE 5155 PRAIRIE AVE 5154 S PRAIRIE AVE 5154 S PRAIRIE AVE 5155 S PRAIRIE AVE 5155 S PRAIRIE AVE 5151 S WABASH AVE 5152 S PRAIRIE AVE 5153 S PRAIRIE AVE 5153 S PRAIRIE AVE 5154 S WELLS ST 5021 S WABLS ST 5021 S WABASH AVE 5155 S PRAIRIE AVE 5154 S PRAIRIE AVE 5155 S PRAIRIE AVE 5155 S PRAIRIE AVE 5155 S PRAIRIE AVE 5155 S WELLS ST 5021 S WABLS ST 5021 S WABLS ST 5021 S WABLS ST 5031 S WABLS ST | Owned by City | RM-5 RM-5 RM-5 RS-3 RS-3 RT-4 B3-3 RM-5 RM-5 RM-5 RM-5 RM-5 RM-5 RM-5 RM-5 | 3 GRAND BOULEVARD 3 GRAND BOULEVARD 3 ENGLEWOOD 3 WASHINGTON PARK 3 FULLER PARK 3 GRAND BOULEVARD 3 GRAND BOULEVARD 3 DOUGLAS 3 FULLER PARK 3 GRAND BOULEVARD 3 GRAND BOULEVARD 3 GRAND BOULEVARD 3 WASHINGTON PARK 3 WASHINGTON PARK 3 WASHINGTON PARK 3 FULLER PARK 3 FULLER PARK 3 GRAND BOULEVARD 3 WASHINGTON PARK 4 WASHINGTON PARK 5 FULLER PARK 5 WASHINGTON PARK 6 GRAND BOULEVARD 7 WASHINGTON PARK 7 WASHINGTON PARK 8 WASHINGTON PARK 9 WASHINGTON PARK 9 WASHINGTON PARK 10 WASHINGTON PARK 10 WASHINGTON PARK 11 WASHINGTON PARK 12 WASHINGTON PARK 13 WASHINGTON PARK 14 GRAND BOULEVARD 15 GRAND BOULEVARD 16 GRAND BOULEVARD 17 WASHINGTON PARK 18 GRAND BOULEVARD 18 GRAND BOULEVARD 18 GRAND BOULEVARD 19 GRAND BOULEVARD 19 GRAND BOULEVARD 19 GRAND BOULEVARD 10 GRAND BOULEVARD 10 GRAND BOULEVARD 10 GRAND BOULEVARD 10 GRAND BOULEVARD 11 GRAND BOULEVARD 11 GRAND BOULEVARD 12 GRAND BOULEVARD 13 GRAND BOULEVARD 14 GRAND BOULEVARD 15 GRAND BOULEVARD 15 GRAND BOULEVARD 16 GRAND BOULEVARD 17 GRAND BOULEVARD 17 GRAND BOULEVARD 18 GRAND BOULEVARD | Partially Verified Partially Verified Unverified Unveri | |
| 20-03-123-018-0000 20-03-03-019-0000 20-16-206-054-0000 20-16-206-054-0000 20-16-206-054-0000 20-03-104-006-0000 20-03-407-037-0000 17-34-306-032-0000 17-34-306-032-0000 17-34-306-033-0000 17-34-306-035-0000 17-34-306-035-0000 17-34-306-035-0000 17-34-306-036-0000 20-03-408-027-0000 20-03-408-027-0000 20-03-408-027-0000 20-10-121-018-0000 20-10-121-018-0000 20-10-121-018-0000 20-10-307-018-0000 20-10-307-018-0000 20-10-307-018-0000 20-10-307-018-0000 20-10-308-018-018-018-018-018-018-018-018-018-0 | 4247 S CALUMET AVE 4322 S PRAIRIE AVE 344 W 56TH PI 5256 S LAFAYETTE AVE 3940 S WELLS ST 307 E PERSHING RD 4436 S VINCENNES AVE 29 E 36TH PL 3666 S WABASH AVE 3660 S WABASH AVE 3660 S WABASH AVE 10 E 37TH ST 3651 S INDIANA AVE 215 W 43RD ST 4319 S WELLS ST 42 E 44TH PL 4734 S PRINCETON AVE 209 E 50TH ST 5037 S INDIANA AVE 5131 S CALUMET AVE 5345 S STATE ST 4711 S CALUMET AVE 5345 S STATE ST 4711 S CALUMET AVE 350 W GARFIELD BLVD 5422 S MICHIGAN AVE 315 W 48RS HP P 5011 S SHIELDS AVE 4810 S WABASH AVE 318 E 49TH ST 513 S VABASH AVE 5168 S MICHIGAN AVE 5125 S WABASH AVE 5168 S MICHIGAN AVE 517 S PRAIRIE AVE | Owned by City | RM-5 RM-5 RM-5 RS-3 RS-3 RT-4 B3-3 RM-5 RM-5 RM-5 RM-5 RM-5 RM-5 B3-1 RS-3 RT-4 RS-3 RM-5 B3-1 RS-3 RT-4 RS-3 RT-4 RS-3 RM-5 B3-1 RS-3 RM-5 B3-1 RS-3 RM-5 RS-3 RT-4 RM-5 RM-5 RM-5 RT-4 RM-5 RT-4 RM-5 RT-4 RM-5 RM-5 RM-5 RM-5 RM-5 RM-5 RM-5 RM-5 | 3 GRAND BOULEVARD 3 GRAND BOULEVARD 3 GRAND BOULEVARD 3 ENGLEWOOD 3 WASHINGTON PARK 3 FULLER PARK 3 GRAND BOULEVARD 3 DOUGLAS 3 FULLER PARK 3 FULLER PARK 3 GRAND BOULEVARD 3 GRAND BOULEVARD 3 GRAND BOULEVARD 3 GRAND BOULEVARD 3 WASHINGTON PARK 3 WASHINGTON PARK 3 WASHINGTON PARK 3 FULLER PARK 3 WASHINGTON PARK 3 GRAND BOULEVARD 3 GRAND BOULEVARD 3 GRAND BOULEVARD 3 GRAND BOULEVARD 3 FULLER PARK 3 WASHINGTON PARK | Partially Verified Partially Verified Unverified Unveri | |
| 20-03-123-018-0000 20-03-03-019-0000 20-16-206-054-0000 20-16-206-054-0000 20-04-201-017-0000 20-03-104-006-0000 20-03-407-037-0000 17-34-306-032-0000 17-34-306-033-0000 17-34-306-033-0000 17-34-306-033-0000 17-34-306-033-0000 17-34-306-033-0000 17-34-306-039-0000 20-04-403-005-0000 20-04-403-005-0000 20-04-403-005-0000 20-01-121-005-0000 20-10-121-018-0000 20-10-121-018-0000 20-10-306-007-0000 20-10-306-007-0000 20-10-306-007-0000 20-10-306-007-0000 20-10-306-007-0000 20-10-306-007-0000 20-10-306-007-0000 20-10-306-007-0000 20-10-306-007-0000 20-10-306-007-0000 20-10-306-007-0000 20-10-306-007-0000 20-10-306-007-0000 20-10-306-007-0000 20-10-306-007-0000 20-10-306-007-0000 20-10-306-008-0000 20-10-306-008-0000 20-10-305-008-0000 20-10-305-008-0000 20-10-305-008-0000 20-10-305-008-0000 20-10-305-008-0000 20-10-305-008-0000 20-10-305-008-0000 20-10-316-030-0000 20-10-316-030-0000 20-10-316-030-0000 20-10-316-030-0000 20-03-316-030-0000 20-03-316-030-0000 20-03-314-018-0000 20-03-314-018-0000 20-03-314-018-0000 20-03-314-018-0000 20-03-314-018-0000 20-03-314-018-0000 20-03-314-018-0000 20-03-314-018-0000 20-03-314-018-0000 20-03-314-018-0000 20-03-314-018-0000 20-03-314-018-0000 | 4247 S CALUMET AVE 4322 S PRAIRIE AVE 344 W 56TH PL 526 S LAFAYETTE AVE 3940 S WELLS ST 307 E PERSHING RD 4436 S VINCENNES AVE 29 E 36TH PL 3656 S WABASH AVE 3660 S WABASH AVE 3660 S WABASH AVE 10 E 37TH ST 3651 S INDIANA AVE 215 W 43RD ST 4319 S WELLS ST 542 E 44TH PL 4734 S PRINCETON AVE 209 E 50TH ST 5037 S INDIANA AVE 5131 S CALUMET AVE 5131 S WABASH AVE 315 W 48TH PL 5011 S SHIELDS AVE 4810 S WABASH AVE 315 E 49TH ST 5135 WABASH AVE 5168 S MICHIGAN AVE 519 E GARFIELD BLVD 5415 SINDIANA AVE 519 E GARFIELD BLVD 5415 INDIANA AVE 519 F GARFIELD BLVD 5415 S PRAIRIE AVE 5131 S PRAIRIE AVE 5131 S PRAIRIE AVE 5131 S PRAIRIE AVE 5143 S PRAIRIE AVE 5143 S PRAIRIE AVE 5143 S PRAIRIE AVE 5145 S PRAIRIE AVE 5151 S WABASH AVE 5151 S WABASH AVE 5165 S WELLS ST 5021 S WABASH AVE 5165 S WELLS ST 5021 S WABASH AVE 5165 S WELLS ST 5021 S WABASH AVE 5175 PRAIRIE A | Owned by City | RM-5 RM-5 RS-3 RS-3 RS-3 RS-3 RM-5 RM-5 RM-5 RM-5 RM-5 RM-5 RM-5 RM-5 | 3 GRAND BOULEVARD 3 GRAND BOULEVARD 3 ENGLEWOOD 3 WASHINGTON PARK 3 FULLER PARK 3 GRAND BOULEVARD 3 GRAND BOULEVARD 3 GRAND BOULEVARD 3 DOUGLAS 3 FULLER PARK 3 GRAND BOULEVARD 3 WASHINGTON PARK 3 WASHINGTON PARK 3 FULLER PARK 3 FULLER PARK 3 FULLER PARK 3 GRAND BOULEVARD 3 WASHINGTON PARK 3 GRAND BOULEVARD 3 FULLER PARK 3 GRAND BOULEVARD 3 GRAND BOULEVARD 3 GRAND BOULEVARD 3 GRAND BOULEVARD | Partially Verified Partially Verified Unverified Unveri | |
| 20-03-123-018-0000 20-03-03-018-0000 20-16-206-054-0000 20-16-206-054-0000 20-03-104-006-0000 20-03-104-006-0000 20-03-407-037-0000 17-34-306-032-0000 17-34-306-033-0000 17-34-306-033-0000 17-34-306-038-0000 17-34-306-038-0000 17-34-306-038-0000 17-34-306-046-0000 17-34-309-044-0000 20-04-403-008-0000 20-04-403-008-0000 20-04-10-108-0000 20-10-121-018-0000 20-10-121-018-0000 20-10-306-007-0000 20-10-306-007-0000 20-10-306-007-0000 20-10-306-007-0000 20-10-306-007-0000 20-10-306-007-0000 20-10-306-007-0000 20-10-306-007-0000 20-10-306-007-0000 20-10-306-007-0000 20-10-306-007-0000 20-10-306-007-0000 20-10-306-007-0000 20-10-306-007-0000 20-10-306-007-0000 20-10-306-007-0000 20-10-306-007-0000 20-10-306-007-0000 20-10-306-007-0000 20-10-308-008-0000 20-10-308-008-0000 20-10-308-008-0000 20-10-308-008-0000 20-10-308-008-0000 20-10-308-008-0000 20-10-308-008-0000 20-10-308-008-0000 20-10-308-008-0000 20-10-308-008-0000 20-10-308-008-0000 20-10-308-008-0000 20-10-308-008-0000 20-10-308-008-0000 20-10-308-008-0000 20-10-308-008-0000 20-10-308-008-0000 20-10-308-008-0000 20-10-308-008-0000 20-10-308-008-0000 20-10-308-008-0000 20-10-308-008-0000 20-10-308-008-0000 20-10-308-008-0000 20-10-308-008-0000 20-10-308-008-0000 20-10-308-008-0000 20-10-308-008-0000 20-10-308-008-0000 20-10-308-008-0000 20-10-308-008-0000 20-10-308-008-0000 20-10-308-008-0000 20-10-308-008-0000 20-10-308-008-0000 20-10-308-008-0000 20-10-308-008-0000 20-10-308-008-0000 20-10-308-008-0000 20-10-308-008-0000 20-10-308-008-0000 20-10-308-008-0000 20-10-308-008-0000 20-10-308-008-0000 20-10-308-008-0000 20-10-308-008-0000 20-10-308-008-0000 20-10-308-008-0000 20-10-308-008-0000 20-10-308-008-0000 20-10-308-008-0000 20-10-308-008-0000 20-10-308-008-0000 20-10-308-008-0000 20-10-308-008-0000 20-10-308-008-0000 20-10-308-008-0000 20-10-308-008-0000 20-10-308-008-0000 20-10-308-008-0000 20-10-308-008-0000 20-10-308-008-0000 20-10-308-008-0000 20-10-308-008-0000 20-10-308-008-0000 20-10-308-008-0000 20-10-308-008-0000 20-10-308-008-0000 20-10-308-008-0 | 4247 S CALUMET AVE 4322 S PRAIRIE AVE 344 W 56TH PL 526 S LAFAYETTE AVE 3940 S WELLS ST 307 E PERSHING RD 4436 S VINCENNES AVE 29 E 36TH PL 3656 S WABASH AVE 3660 S WABASH AVE 3660 S WABASH AVE 3661 S WABASH AVE 10 E 37TH ST 3651 S INDIANA AVE 215 W 43RD ST 4319 S WELLS ST 542 E 44TH PL 4734 S PRINCETON AVE 209 E 50TH ST 5037 S INDIANA AVE 5131 S CALUMET AVE 5345 S TATE ST 4711 S CALUMET AVE 5345 S TATE ST 547 S WABASH AVE 350 W GARFIELD BLVD 5422 S MICHIGAN AVE 315 W 48TH PL 5011 S SHIELDS AVE 4810 S WABASH AVE 318 E 45TH ST 5213 S WABASH AVE 318 E 45TH ST 5213 S WABASH AVE 5135 S PRAIRIE AVE 5237 S PRAIRIE AVE 5237 S PRAIRIE AVE 5237 S PRAIRIE AVE 5231 S WABASH AVE 5133 PRAIRIE AVE 5231 S PRAIRIE AVE 5237 S PRAIRIE AVE 5231 S WABASH AVE 5245 S WELLS ST 5021 S WABASH AVE | Owned by City | RM-5 RM-5 RM-5 RS-3 RS-3 RS-3 RM-5 RM-5 RM-5 RM-5 RM-5 RM-5 RM-5 B3-1 RS-3 RT-4 RS-3 RM-5 B3-1 RS-3 RT-4 RS-3 RM-5 RM-5 RM-5 RM-5 RM-5 RM-5 RM-5 RM-5 | 3 GRAND BOULEVARD 3 GRAND BOULEVARD 3 ENGLEWOOD 3 WASHINGTON PARK 3 FULLER PARK 3 GRAND BOULEVARD 3 GRAND BOULEVARD 3 DOUGLAS 3 FULLER PARK 3 GRAND BOULEVARD 3 GRAND BOULEVARD 3 GRAND BOULEVARD 3 WASHINGTON PARK 3 WASHINGTON PARK 3 WASHINGTON PARK 3 FULLER PARK 3 GRAND BOULEVARD 3 GRAND BOULEVARD 3 GRAND BOULEVARD 3 GRAND BOULEVARD 3 WASHINGTON PARK 4 WASHINGTON PARK 5 FULLER PARK 6 GRAND BOULEVARD 7 WASHINGTON PARK 8 WASHINGTON PARK 9 WASHINGTON PARK 9 WASHINGTON PARK 10 WASHINGTON PARK 10 WASHINGTON PARK 10 WASHINGTON PARK 11 WASHINGTON PARK 12 WASHINGTON PARK 13 WASHINGTON PARK 14 WASHINGTON PARK 15 GRAND BOULEVARD 16 GRAND BOULEVARD 17 WASHINGTON PARK 17 GRAND BOULEVARD 18 GRAND BOULEVARD 18 GRAND BOULEVARD 19 FULLER PARK 19 GRAND BOULEVARD 19 FULLER PARK 20 GRAND BOULEVARD 21 GRAND BOULEVARD 21 GRAND BOULEVARD 22 GRAND BOULEVARD 23 GRAND BOULEVARD 24 GRAND BOULEVARD 25 GRAND BOULEVARD 26 GRAND BOULEVARD 27 GRAND BOULEVARD 2 | Partially Verified Partially Verified Unverified Unveri | 1/21/1970 |
| 20-03-123-018-0000 20-03-03-019-0000 20-16-206-054-0000 20-16-206-054-0000 20-04-201-017-0000 20-03-104-006-0000 20-03-407-037-0000 17-34-306-032-0000 17-34-306-033-0000 17-34-306-033-0000 17-34-306-033-0000 17-34-306-033-0000 17-34-306-033-0000 17-34-306-039-0000 20-04-403-005-0000 20-04-403-005-0000 20-04-403-005-0000 20-01-121-005-0000 20-10-121-018-0000 20-10-121-018-0000 20-10-306-007-0000 20-10-306-007-0000 20-10-306-007-0000 20-10-306-007-0000 20-10-306-007-0000 20-10-306-007-0000 20-10-306-007-0000 20-10-306-007-0000 20-10-306-007-0000 20-10-306-007-0000 20-10-306-007-0000 20-10-306-007-0000 20-10-306-007-0000 20-10-306-007-0000 20-10-306-007-0000 20-10-306-007-0000 20-10-306-008-0000 20-10-306-008-0000 20-10-305-008-0000 20-10-305-008-0000 20-10-305-008-0000 20-10-305-008-0000 20-10-305-008-0000 20-10-305-008-0000 20-10-305-008-0000 20-10-316-030-0000 20-10-316-030-0000 20-10-316-030-0000 20-10-316-030-0000 20-03-316-030-0000 20-03-316-030-0000 20-03-314-018-0000 20-03-314-018-0000 20-03-314-018-0000 20-03-314-018-0000 20-03-314-018-0000 20-03-314-018-0000 20-03-314-018-0000 20-03-314-018-0000 20-03-314-018-0000 20-03-314-018-0000 20-03-314-018-0000 20-03-314-018-0000 | 4247 S CALUMET AVE 4322 S PRAIRIE AVE 344 W 56TH PL 526 S LAFAYETTE AVE 3940 S WELLS ST 307 E PERSHING RD 4436 S VINCENNES AVE 29 E 36TH PL 3656 S WABASH AVE 3660 S WABASH AVE 3660 S WABASH AVE 10 E 37TH ST 3651 S INDIANA AVE 215 W 43RD ST 4319 S WELLS ST 542 E 44TH PL 4734 S PRINCETON AVE 209 E 50TH ST 5037 S INDIANA AVE 5131 S CALUMET AVE 5131 S WABASH AVE 315 W 48TH PL 5011 S SHIELDS AVE 4810 S WABASH AVE 315 E 49TH ST 5135 WABASH AVE 5168 S MICHIGAN AVE 519 E GARFIELD BLVD 5415 SINDIANA AVE 519 E GARFIELD BLVD 5415 INDIANA AVE 519 F GARFIELD BLVD 5415 S PRAIRIE AVE 5131 S PRAIRIE AVE 5131 S PRAIRIE AVE 5131 S PRAIRIE AVE 5143 S PRAIRIE AVE 5143 S PRAIRIE AVE 5143 S PRAIRIE AVE 5145 S PRAIRIE AVE 5151 S WABASH AVE 5151 S WABASH AVE 5165 S WELLS ST 5021 S WABASH AVE 5165 S WELLS ST 5021 S WABASH AVE 5165 S WELLS ST 5021 S WABASH AVE 5175 PRAIRIE A | Owned by City | RM-5 RM-5 RS-3 RS-3 RS-3 RS-3 RM-5 RM-5 RM-5 RM-5 RM-5 RM-5 RM-5 RM-5 | 3 GRAND BOULEVARD 3 GRAND BOULEVARD 3 ENGLEWOOD 3 WASHINGTON PARK 3 FULLER PARK 3 GRAND BOULEVARD 3 GRAND BOULEVARD 3 GRAND BOULEVARD 3 DOUGLAS 3 FULLER PARK 3 GRAND BOULEVARD 3 WASHINGTON PARK 3 WASHINGTON PARK 3 FULLER PARK 3 FULLER PARK 3 FULLER PARK 3 GRAND BOULEVARD 3 WASHINGTON PARK 3 GRAND BOULEVARD 3 FULLER PARK 3 GRAND BOULEVARD 3 GRAND BOULEVARD 3 GRAND BOULEVARD 3 GRAND BOULEVARD | Partially Verified Partially Verified Unverified Unveri | |

| 20-09-219-047-0000 | 238 W 51ST ST | Owned by City - | B1-1 | 3 FULLER PARK | Verified | 1/22/2001 - |
|--------------------------------------------------------------------------------------------------------------------------------------------------------------------------------------------------------------------------------------------------------------------------------------------------------------------------------------------------------------------------------------------------------------------------------------------------------------------------------------------------------------------------------------------------------------------------------------------------------------------------------------------------------------------------------------------------------------------------------------------------------------------------------------------------------------------------------------------------------------------------------------------------------------------------------------------------------------------------------------------------------------------------------------------------------------------------------------------------------------------------------------------------------------------------------------------------------------------------------------------------------------------------------------------------------------------------------------------------------------------------------------------------------------------------------------------------------------------------------------------------------------------------------------------------------------------------------------------------------------------------------------------------------------------------------------------------------------------------------------------------------------------------------------------------------------------------------------------------------------------------------------------------------------------------------------------------------------------------------------------------------------------------------------------------------------|--------------------------------------------------------------------------------------------------------------------------------------------------------------------------------------------------------------------------------------------------------------------------------------------------------------------------------------------------------------------------------------------------------------------------------------------------------------------------------------------------------------------------------------------------------------------------------------------------------------------------------------------------------------------------------------------------------------------------------------------------------------------------------------------------------------------------------------------------------------------------------------------------------------------------------------------------------------------------------------------------------------------------------------------------------------------------------------------------------------------------------------------------------------------------------------------------------------------------------------------------------------------------------------------------------------------------------------------------------------------------------------------------------------------------------------------------------------------------------------------------------------------------------------------------------------------------------------------------------------------------------------------------------------------------------------------------------------------------------------------------------------------------------------------------------------------------------------------------------------------------------------------------------------------------------------------------------------------------------------------------------------------------------------------------------------------------------------------------------------------------------|--------------------------------------------------------------------------------------------------------------------------------------------------------------------------------------------------------------------------------------------------------------------------------------------------------------------------------------------------------------------------------------------------------------------------------------------------------------------------------------------------------------------------------------------------------------------------------------------------------------------------------------------------------------------------------------------------------------------------------------------------------------------------------------------------------------------------------------------------------------------------------------------------------------------------------------------------------------------------------------------------------------------------------------------------------------------------------------------------------------------------------------------------------------------------------------------------------------------------------------------------------------------------------------------------------------------------------------------------------------------------------------------------------------------------------------------------------------------------------------------------------------------------------------------------------------------------------------------------------------------------------------------------------------------------------------------------------------------------------------------------------------------------------------------------------------------------------------------------------------------------------------------------------------------------------------------------------------------------------------------------------------------------------------------------------------------------------------------------------------------------------|-------------------------------------------------------------------------------------------------------------------------------------------------|--------------------------------------------------------------------------------------------------------------------------------------------------------------------------------------------------------------------------------------------------------------------------------------------------------------------------------------------------------------------------------------------------------------------------------------------------------------------------------------------------------------------------------------------------------------------------------------------------------------------------------------------------------------------------------------------------------------------------------------------------------------------------------------------------------------------------------------------------------------------------------------------------------------------------------------------------------------------------------------------------------------------------------------------------------------------------------------------------------------------------------------------------------------------------------------------------------------------------------------------------------------------------------------------------------------------------------------------------------------------------------------------------------------------------------------------------------------------------------------------------------------------------------------------------------------------------------------------------------------------------------------------------------------------------------------------------------------------------------------------------------------------------------------------------------------------------------------------------------------------------------------------------------------------------------------------------------------------------------------------------------------------------------------------------------------------------------------------------------------------------------|--------------------------------------------------------------------------------------------------------------------------------------------------------------------------------------------------------------------------------------------------------------------------------------------------------------------------------------------------------------------------------------------------------------------------------------------------------------------------------------------------------------------------------------------------------------------------------------------------------------------------------------------------------------------------------------------------------------------------------------------------------------------------------------------------------------------------------------------------------------------------------------------------------------------------------------------------------------------------------------------------------------------------------------------------------------------------------------------------------------------------------------------------------------------------------------------------------------------------------------------------------------------------------------------------------------------------------------------------------------------------------------------------------------------------------------------------------------------------------------------------------------------------------------------------------------------------------------------------------------------------------------------------------------------------------------------------------------------------------------------------------------------------------------------------------------------------------------------------------------------------------------------------------------------------------------------------------------------------------------------------------------------------------------------------------------------------------------------------------------------------------|------------------------------------------------------------------------------------------------------|
| 20-10-101-001-0000 | 45 E 47TH ST | Owned by City - | | 3 GRAND BOULEVARD | Verified | 8/11/1977 - |
| 20-16-201-073-0000 | 5626 S PRINCETON AVE | Owned by City - | RS-3 | 3 ENGLEWOOD | Unverified - | 4/24/4005 |
| 20-03-305-034-0000 20-03-408-002-0000 | 4348 S DR MARTIN LUTHER KING JR DR 4411 S VINCENNES AVE | Owned by City - | | 3 GRAND BOULEVARD 3 GRAND BOULEVARD | Verified Verified | 1/24/1995 - |
| | | Owned by City - Owned by City - | | | | 8/23/1982 - 2/2/2001 - |
| 20-10-301-042-0000 20-03-422-004-0000 | 5138 S MICHIGAN AVE 417 E 46TH PL | Owned by City - Owned by City - | RM-5 RM-5 | 3 WASHINGTON PARK 3 GRAND BOULEVARD | Verified Verified | 6/18/1985 - |
| 20-03-422-004-0000 | 4466 S PRINCETON AVE | | RS-3 | 3 FULLER PARK | Verified | 11/1/1996 - |
| 20-04-415-032-0000 | 5611 S WENTWORTH AVE | Owned by City - | B3-1 | 3 ENGLEWOOD | Unverified - | 11/1/1990 - |
| | 5649 S WENTWORTH AVE | Owned by City - Owned by City - | | 3 ENGLEWOOD | Unverified - | - |
| 20-16-204-030-0000 20-03-501-013-6002 | 201 E 40TH ST | Owned by City - Owned by City - | B3-1 RM-5 | 3 GRAND BOULEVARD | Verified - | 9/3/1986 - |
| 20-03-301-013-6002 | 4365 S SHIELDS AVE | Owned by City - | RS-3 | 3 FULLER PARK | Unverified - | 9/3/1960 - |
| 20-04-443-031-0000 | 134 W SWANN ST | Owned by City - | RS-3 | 3 FULLER PARK | Unverified - | - |
| 17-34-321-019-0000 | 23 E 38TH ST | Owned by City - | | 3 DOUGLAS | Unverified - | - |
| 20-03-222-018-0000 | 441 E 42ND PL | Owned by City - | RM-5 | 3 GRAND BOULEVARD | Unverified - | - |
| 17-34-306-024-0000 | 33 E 36TH PL | Owned by City - | RM-5 | 3 DOUGLAS | Unverified - | |
| 17-34-306-038-0000 | 3664 S WABASH AVE | Owned by City - | RM-5 | 3 DOUGLAS | Unverified - | |
| 20-03-212-038-0000 | 444 E BOWEN AVE | Owned by City - | | 3 GRAND BOULEVARD | Unverified - | |
| 17-34-309-045-0000 | 3653 S INDIANA AVE | Owned by City - | RM-5 | 3 DOUGLAS | Unverified - | |
| 20-04-403-007-0000 | 4317 S WELLS ST | Owned by City - | RS-3 | 3 FULLER PARK | Unverified - | |
| 20-09-201-039-0000 | 4821 S SHIELDS AVE | Owned by City - | RS-3 | 3 FULLER PARK | Unverified - | |
| 20-09-201-045-0000 | 4726 S PRINCETON AVE | Owned by City - | | 3 FULLER PARK | Unverified - | _ |
| 20-10-123-017-0000 | 5000 S DR MARTIN LUTHER KING JR DR | Owned by City - | B3-3 | 3 GRAND BOULEVARD | Unverified - | _ |
| 20-10-123-021-0000 | 5026 S DR MARTIN LUTHER KING JR DR | Owned by City - | RS-1 | 3 GRAND BOULEVARD | Unverified - | _ |
| 20-10-201-012-0000 | 4732 S FORRESTVILLE AVE | Owned by City - | RM-5 | 3 GRAND BOULEVARD | Unverified - | _ |
| 20-10-116-002-0000 | 4905 S PRAIRIE AVE | Owned by City - | RM-5 | 3 GRAND BOULEVARD | Unverified - | _ |
| 20-10-116-023-0000 | 4932 S CALUMET AVE | Owned by City - | | 3 GRAND BOULEVARD | Unverified - | _ |
| 20-10-121-009-0000 | 217 E 50TH ST | Owned by City - | RM-5 | 3 GRAND BOULEVARD | Unverified - | _ |
| 20-10-104-014-0000 | 310 E 48TH ST | Owned by City - | RM-5 | 3 GRAND BOULEVARD | Unverified - | _ |
| 20-09-303-008-0000 | 5115 S LOWE AVE | Owned by City - | | 3 NEW CITY | Unverified - | _ |
| 20-10-305-058-0000 | 5216 S CALUMET AVE | Owned by City - | | 3 WASHINGTON PARK | Unverified - | _ |
| 20-10-306-017-0000 | 5159 S CALUMET AVE | Owned by City - | RM-5 | 3 WASHINGTON PARK | Unverified - | _ |
| 20-10-105-003-0000 | 4755 S CALUMET AVE | Owned by City - | B3-3 | 3 GRAND BOULEVARD | Unverified - | |
| 20-09-408-017-0000 | 5206 S PRINCETON AVE | Owned by City - | | 3 FULLER PARK | Unverified - | |
| 20-09-410-037-0000 | 5236 S WELLS ST | Owned by City - | | 3 FULLER PARK | Unverified - | |
| 20-09-416-020-0000 | 5363 S SHIELDS AVE | Owned by City - | RS-3 | 3 FULLER PARK | Unverified - | - |
| 20-10-309-021-0000 | 5403 S WABASH AVE | | RT-4 | 3 WASHINGTON PARK | Unverified - | - |
| 20-10-303-021-0000 | | Owned by City - | RT-4 | 3 GRAND BOULEVARD | | - |
| | 4909 S WABASH AVE | Owned by City - Owned by City - | | 3 FULLER PARK | Unverified - | - |
| 20-09-218-002-0000 | 5001 S SHIELDS AVE | | | 3 FULLER PARK | Unverified - | - |
| 20-09-218-040-0000 | 322 W 51ST ST | Owned by City - | RS-3 | | Unverified - | - |
| 20-10-111-010-0000 | 4845 S CALUMET AVE | Owned by City - | RM-5 | 3 GRAND BOULEVARD | Unverified - | - |
| 20-09-310-023-0000 | 5257 S UNION AVE | Owned by City - | RS-3 | 3 NEW CITY | Unverified - | - |
| 20-09-219-008-0000 | 5021 S PRINCETON AVE | Owned by City - | | 3 FULLER PARK | Unverified - | - |
| 20-10-312-008-0000 | 5325 S PRAIRIE AVE | Owned by City - | RM-5 | 3 WASHINGTON PARK | Unverified - | - |
| 20-10-302-002-0000 | 5113 S MICHIGAN AVE | Owned by City - | B3-3 | 3 WASHINGTON PARK | Unverified - | - |
| 20-10-313-013-0000 | 5316 S DR MARTIN LUTHER KING JR DR | Owned by City - | RM-5 | 3 WASHINGTON PARK | Unverified - | - |
| 20-10-303-013-0000 | 5220 S INDIANA AVE | Owned by City - | | 3 WASHINGTON PARK | Unverified - | - |
| 20-10-102-006-0000 | 4731 S MICHIGAN AVE | Owned by City - | | 3 GRAND BOULEVARD | Unverified - | - |
| 20-10-304-028-0000 | 5227 S INDIANA AVE | Owned by City - | - RM-5 | 3 WASHINGTON PARK | | |
| | | | | | Unverified - | 40/0/4000 |
| 20-03-421-020-0000 | 434 E 46TH PL | Owned by City - | RM-5 | 3 GRAND BOULEVARD | Partially Verified | 12/2/1996 - |
| 20-03-316-019-0000 | 4516 S CALUMET AVE | Owned by City - | RM-5 RM-5 | 3 GRAND BOULEVARD 3 GRAND BOULEVARD | Partially Verified Unverified - | 12/2/1996 - |
| 20-03-316-019-0000 20-03-121-025-0000 | 4516 S CALUMET AVE 4218 S PRAIRIE AVE | Owned by City - Owned by City - | RM-5 RM-5 RM-5 | 3 GRAND BOULEVARD 3 GRAND BOULEVARD 3 GRAND BOULEVARD | Partially Verified Unverified - Unverified - | 12/2/1996 - - - |
| 20-03-316-019-0000 20-03-121-025-0000 20-03-323-010-0000 | 4516 S CALUMET AVE 4218 S PRAIRIE AVE 4643 S CALUMET AVE | Owned by City - Owned by City - Owned by City - | RM-5 RM-5 RM-5 RM-5 | 3 GRAND BOULEVARD 3 GRAND BOULEVARD 3 GRAND BOULEVARD 3 GRAND BOULEVARD | Partially Verified Unverified - Unverified - Unverified - | - - - |
| 20-03-316-019-0000 20-03-121-025-0000 20-03-323-010-0000 20-04-206-040-0000 | 4516 S CALUMET AVE 4218 S PRAIRIE AVE 4643 S CALUMET AVE 3935 S DEARBORN ST | Owned by City - Owned by City - Owned by City - Owned by City - | RM-5 RM-5 RM-5 RM-5 PD 1143 | 3 GRAND BOULEVARD 3 GRAND BOULEVARD 3 GRAND BOULEVARD 3 GRAND BOULEVARD 3 GRAND BOULEVARD | Partially Verified Unverified - Unverified - Unverified - Verified | 12/2/1996 - - - - - - 4/2/2004 - |
| 20-03-316-019-0000 20-03-121-025-0000 20-03-323-010-0000 20-04-206-040-0000 20-04-222-018-0000 | 4516 S CALUMET AVE 4218 S PRAIRIE AVE 4643 S CALUMET AVE 3935 S DEARBORN ST 4215 S PRINCETON AVE | Owned by City - | RM-5 RM-5 RM-5 RM-5 RM-5 PD 1143 | 3 GRAND BOULEVARD 3 FULLER PARK | Partially Verified Unverified - Unverified - Unverified - Verified - Unverified - | - - - |
| 20-03-316-019-0000 20-03-121-025-0000 20-03-323-010-0000 20-04-206-040-0000 20-04-222-018-0000 20-03-122-036-0000 | 4516 S CALUMET AVE 4218 S PRAIRIE AVE 4643 S CALUMET AVE 3935 S DEARBORN ST 4215 S PRINCETON AVE 4228 S CALUMET AVE | Owned by City | RM-5 RM-5 RM-5 RM-5 PD 1143 RS-3 RM-5 | 3 GRAND BOULEVARD 3 FULLER PARK 3 GRAND BOULEVARD | Partially Verified Unverified - Unverified - Verified - Unverified - Unverified - Unverified - | - - - |
| 20-03-316-019-0000 20-03-121-025-0000 20-03-323-010-0000 20-04-206-040-0000 20-04-222-018-0000 20-03-122-036-0000 20-03-122-036-0000 20-03-308-011-0000 | 4516 S CALUMET AVE 4218 5 PRAIRIE AVE 4643 5 CALUMET AVE 3935 S DEARBORN ST 4215 5 PRINCETON AVE 4228 5 CALUMET AVE 4441 S MICHIGAN AVE | Owned by City - | RM-5 RM-5 RM-5 RM-5 PD 1143 RS-3 RM-5 RM-5 | 3 GRAND BOULEVARD 3 FULLER PARK 3 GRAND BOULEVARD 3 GRAND BOULEVARD 3 GRAND BOULEVARD | Partially Verified Unverified - Unverified - Verified - Verified - Unverified - Unverified - Unverified - Unverified - | - - - |
| 20-03-316-019-0000 20-03-121-025-0000 20-03-323-010-0000 20-04-226-040-0000 20-04-222-018-0000 20-03-122-036-0000 20-03-308-011-0000 20-03-313-009-0000 | 4516 S CALUMET AVE 4218 5 PRAIRIE AVE 4643 S CALUMET AVE 3935 S DEARBORN ST 4215 5 PRINCETON AVE 4228 S CALUMET AVE 4441 S MICHIGAN AVE 4525 S WABASH AVE | Owned by City - | RM-5 RM-5 RM-5 RM-5 PD 1143 RS-3 RM-5 RM-5 | 3 GRAND BOULEVARD 5 FULLER PARK 3 GRAND BOULEVARD 3 GRAND BOULEVARD 3 GRAND BOULEVARD 3 GRAND BOULEVARD | Partially Verified Unverified - Unverified - Unverified - Verified Unverified - | - - - |
| 20-03-316-019-0000 20-03-121-025-0000 20-03-323-010-0000 20-04-206-040-0000 20-03-122-036-0000 20-03-308-011-0000 20-03-313-009-0000 20-03-418-008-0000 | 4516 S CALUMET AVE 4218 S PRAIRIE AVE 4643 S CALUMET AVE 3935 S DEARBORN ST 4215 S PRINCETON AVE 4228 S CALUMET AVE 4441 S MICHIGAN AVE 4525 S WABASH AVE 621 E 45TH ST | Owned by City | RM-5 RM-5 RM-5 RM-5 PD 1143 RS-3 RM-5 RM-5 RT-4 | 3 GRAND BOULEVARD | Partially Verified Unverified - Unverified - Unverified - Verified - Unverified - | - - - |
| 20-03-316-019-0000 20-03-121-025-0000 20-03-323-010-0000 20-04-206-040-0000 20-04-222-018-0000 20-03-308-011-0000 20-03-313-009-0000 20-03-313-009-0000 20-03-418-008-0000 20-03-422-018-0000 | 4516 S CALUMET AVE 4218 5 PRAIRIE AVE 4643 5 CALUMET AVE 3935 S DEARBORN ST 4215 5 PRINCETON AVE 4228 5 CALUMET AVE 4441 S MICHIGAN AVE 4525 S WABASH AVE 621E 4 STH ST 424 E 47TH ST | Owned by City | RM-5 RM-5 RM-5 PD 1143 RS-3 RM-5 RM-5 RM-5 RT-4 RT-4 | 3 GRAND BOULEVARD 3 FULLER PARK 3 GRAND BOULEVARD | Partially Verified Unverified - Unverified - Unverified - Verified - Unverified - | - - - |
| 20-03-316-019-0000 20-03-121-025-0000 20-03-123-010-0000 20-04-206-040-0000 20-04-222-018-0000 20-03-3122-036-0000 20-03-313-009-0000 20-03-418-008-0000 20-03-418-008-0000 20-03-418-008-0000 20-03-116-013-0000 | 4516 S CALUMET AVE 4218 5 PRAIRIE AVE 4643 S CALUMET AVE 3935 S DEARBORN ST 4215 5 PRINCETON AVE 4228 S CALUMET AVE 4441 S MICHIGAN AVE 4525 S WABASH AVE 621 E 45TH ST 4108 S CALUMET AVE | Owned by City | RM-5 RM-5 RM-5 PD 1143 RS-3 RM-5 RM-5 RT-4 RT-4 B3-3 RM-5 | 3 GRAND BOULEVARD | Partially Verified Unverified - Unverified - Unverified - Verified Unverified - Unverified | - - - |
| 20-03-316-019-0000 20-03-121-025-0000 20-03-123-010-0000 20-04-206-040-0000 20-04-222-018-0000 20-03-308-011-0000 20-03-318-009-0000 20-03-418-008-0000 20-03-418-008-0000 20-03-116-013-0000 20-03-118-034-0000 | 4516 S CALUMET AVE 4218 S PRAIRIE AVE 4643 S CALUMET AVE 3935 S DEARBORN ST 4215 S PRINCETON AVE 4228 S CALUMET AVE 4441 S MICHIGAN AVE 4525 S WABASH AVE 621 E 45TH ST 424 E 47TH ST 4108 S CALUMET AVE 4250 S WABASH AVE | Owned by City | RM-5 RM-5 RM-5 RM-5 RM-5 PD 1143 RS-3 RM-5 RM-5 RM-5 RM-5 RT-4 RT-4 RT-4 RT-4 RT-4 RT-4 | 3 GRAND BOULEVARD | Partially Verified Unverified - Unverified - Unverified - Verified - Unverified - | 4/2/2004 - - - - - - - - - - |
| 20-03-316-019-0000 20-03-121-025-0000 20-03-323-010-0000 20-04-206-040-0000 20-04-222-018-0000 20-03-308-011-0000 20-03-313-009-0000 20-03-313-009-0000 20-03-318-008-0000 20-03-416-018-0000 20-03-116-013-0000 20-03-116-013-0000 20-03-400-016-0000 | 4516 S CALUMET AVE 4218 5 PRAIRIE AVE 4643 5 CALUMET AVE 3935 S DEARBORN ST 4215 5 PRINCETON AVE 4228 5 CALUMET AVE 4441 S MICHIGAN AVE 4525 S WABASH AVE 621 E 45TH ST 424 E 47TH ST 4108 5 CALUMET AVE 4250 S WABASH AVE 5108 5 PRINCETON AVE | Owned by City | RM-5 RM-5 RM-5 PD 1143 RS-3 RM-5 RM-5 RT-4 RT-4 B3-3 RM-5 RM-5 RM-5 | 3 GRAND BOULEVARD 3 FULLER PARK | Partially Verified Unverified - Unverified - Unverified - Verified - Unverified - Partially Verified | 4/2/2004 - - - - - - - - - - - - - - - - - - - |
| 20-03-316-019-0000 20-03-121-025-0000 20-03-123-010-0000 20-04-220-018-0000 20-03-122-036-0000 20-03-313-009-0000 20-03-313-009-0000 20-03-418-008-0000 20-03-116-013-0000 20-03-116-013-0000 20-03-116-013-0000 20-03-118-034-0000 20-03-118-034-0000 20-03-419-018-0000 | 4516 S CALUMET AVE 4218 5 PRAIRIE AVE 4643 S CALUMET AVE 3935 S DEARBORN ST 4215 5 PRINCETON AVE 4228 S CALUMET AVE 4441 5 MICHIGAN AVE 4525 S WABASH AVE 621 E 45TH ST 4108 S CALUMET AVE 4250 S WABASH AVE 5108 5 PRINCETON AVE 5310 S LA SALLE ST | Owned by City | RM-5 RM-5 RM-5 PD 1143 RS-3 RM-5 RM-5 RT-4 B3-3 RM-5 RT-4 RT-4 B3-3 RM-5 RM-5 | 3 GRAND BOULEVARD 3 FOLLER PARK 3 FULLER PARK | Partially Verified Unverified - Unverified - Unverified - Verified - Unverified - Partially Verified Partially Verified | 4/2/2004 |
| 20-03-316-019-0000 20-03-121-025-0000 20-03-123-010-0000 20-04-206-040-0000 20-04-226-018-0000 20-03-308-011-0000 20-03-318-009-0000 20-03-418-008-0000 20-03-418-008-0000 20-03-116-013-0000 20-03-118-034-0000 20-03-118-034-0000 20-03-118-034-0000 20-03-419-018-0000 20-03-419-018-0000 | 4516 S CALUMET AVE 4218 S PRAIRIE AVE 4643 S CALUMET AVE 3935 S DEARBORN ST 4215 S PRINCETON AVE 4228 S CALUMET AVE 4441 S MICHIGAN AVE 4525 S WABASH AVE 621 E 45TH ST 424 E 47TH ST 4108 S CALUMET AVE 4250 S WABASH AVE 5108 S PRINCETON AVE 5310 S LA SALLE ST 424 E 45TH PL | Owned by City | RM-5 RM-5 RM-5 RM-5 RM-5 RM-5 RM-5 RM-5 | 3 GRAND BOULEVARD 3 FULLER PARK 3 GRAND BOULEVARD | Partially Verified Unverified - Unverified - Unverified - Verified - Unverified - Verified - Partially Verified Verified Verified | 4/2/2004 |
| 20-03-316-019-0000 20-03-121-025-0000 20-03-323-010-0000 20-04-206-040-0000 20-04-222-018-0000 20-03-308-011-0000 20-03-313-009-0000 20-03-313-009-0000 20-03-318-008-0000 20-03-422-018-0000 20-03-116-013-0000 20-03-109-1018-0000 20-09-419-018-0000 20-09-419-018-0000 20-09-202-027-0000 | 4516 S CALUMET AVE 4218 5 PRAIRIE AVE 4643 5 CALUMET AVE 3935 S DEARBORN ST 4215 5 PRINCETON AVE 4228 5 CALUMET AVE 4441 S MICHIGAN AVE 4525 S WABASH AVE 621 E 45TH ST 424 E 47TH ST 4108 5 CALUMET AVE 4250 S WABASH AVE 5108 S PRINCETON AVE 5310 S LA SALLE ST 424 E 46TH PL 4755 S PRINCETON AVE | Owned by City | RM-5 RM-5 RM-5 RM-5 PD 1143 RS-3 RM-5 RM-5 RT-4 RT-4 B3-3 RM-5 RM-5 RM-5 RM-5 RM-5 RM-5 RM-5 | 3 GRAND BOULEVARD 3 FULLER PARK 3 FULLER PARK 3 GRAND BOULEVARD 3 FULLER PARK 3 FULLER PARK 3 GRAND BOULEVARD 3 FRAND BOULEVARD | Partially Verified Unverified - Unverified - Unverified - Verified - Unverified - Verified - Partially Verified Verified Verified | 4/2/2004 |
| 20-03-316-019-0000 20-03-121-025-0000 20-03-123-010-0000 20-04-206-040-0000 20-04-222-018-0000 20-03-313-009-0000 20-03-313-009-0000 20-03-318-010-0000 20-03-116-013-0000 20-03-116-013-0000 20-03-118-034-0000 20-03-118-034-0000 20-03-116-013-0000 20-03-116-013-0000 20-03-116-013-0000 20-03-116-013-0000 20-03-116-013-0000 20-03-116-013-0000 20-03-116-013-0000 20-03-116-013-0000 20-03-116-013-0000 20-03-116-013-0000 20-03-03-03-03-03-03-03-03-03-03-03-03-03 | 4516 S CALUMET AVE 4218 5 PRAIRIE AVE 4643 S CALUMET AVE 3935 S DEARBORN ST 4215 5 PRINCETON AVE 4228 S CALUMET AVE 4441 S MICHIGAN AVE 4452 S WABASH AVE 621E 4 STH ST 4108 S CALUMET AVE 4250 S WABASH AVE 5108 5 PRINCETON AVE 5310 S LA SALLE ST 424 E 45TH B I 4755 S PRINCETON AVE 5310 S LA SALLE ST 426 E 45TH P I 4755 S PRINCETON AVE 5647 S WENTWORTH AVE | Owned by City | RM-5 RM-5 RM-5 PD 1143 RS-3 RM-5 RM-5 RT-4 RT-4 B3-3 RM-5 RM-5 RM-5 RM-5 RM-5 RM-5 RM-5 | 3 GRAND BOULEVARD 3 FOAND BOULEVARD 3 FOAND BOULEVARD 3 FULLER PARK 3 FULLER PARK 3 FULLER PARK 3 FULLER PARK 3 FOAND BOULEVARD | Partially Verified Unverified - Verified - | 4/2/2004 |
| 20-03-316-019-0000 20-03-121-025-0000 20-03-123-010-0000 20-04-206-040-0000 20-04-222-018-0000 20-03-308-011-0000 20-03-318-009-0000 20-03-318-008-0000 20-03-418-008-0000 20-03-418-008-0000 20-03-418-018-0000 20-03-418-018-0000 20-03-418-018-0000 20-03-419-018-0000 20-03-421-016-0000 20-03-421-016-0000 20-03-210-0000 20-03-210-0000 20-03-210-0000 20-03-210-0000 20-16-204-029-0000 20-16-205-033-0000 | 4516 S CALUMET AVE 4218 S PRAIRIE AVE 4438 S CALUMET AVE 3935 S DEARBORN ST 4215 S PRINCETON AVE 4228 S CALUMET AVE 4441 S MICHIGAN AVE 4525 S WABASH AVE 621 E 45TH ST 424 E 47TH ST 4108 S CALUMET AVE 4250 S WABASH AVE 5108 S PRINCETON AVE 5310 S LA SALLE ST 424 E 45TH DI 4755 S PRINCETON AVE 547 S WENTWORTH AVE 547 S WENTWORTH AVE 5548 S PERRY AVE | Owned by City | RM-5 RM-5 RM-5 RM-5 RM-5 RM-5 RM-5 RM-5 | 3 GRAND BOULEVARD 3 FULLER PARK 3 FULLER PARK 3 GRAND BOULEVARD 3 FULLER PARK | Partially Verified Unverified - Verified - Unverified - | 4/2/2004 |
| 20-03-316-019-0000 20-03-121-025-0000 20-03-323-010-0000 20-04-206-040-0000 20-04-222-018-0000 20-03-308-011-0000 20-03-313-009-0000 20-03-313-009-0000 20-03-318-008-0000 20-03-422-018-0000 20-03-418-018-0000 20-03-116-013-0000 20-03-116-013-0000 20-03-116-013-0000 20-03-116-013-0000 20-03-116-013-0000 20-03-116-013-0000 20-03-116-013-0000 20-03-116-013-0000 20-03-212-016-0000 20-03-212-016-0000 20-16-204-029-0000 20-16-206-033-0000 20-16-206-055-0000 | 4516 S CALUMET AVE 4218 5 PRAIRIE AVE 4643 5 CALUMET AVE 3935 S DEARBORN ST 4215 5 PRINCETON AVE 4228 5 CALUMET AVE 4441 S MICHIGAN AVE 44525 S WABASH AVE 621 E 45TH ST 424 E 47TH ST 4108 5 CALUMET AVE 4250 S WABASH AVE 5108 S PRINCETON AVE 5310 S LA SALLE ST 424 E 46TH PL 4755 S PRINCETON AVE 5310 S LA SALLE ST 542 E 46TH PL 4755 S PRINCETON AVE 5647 S WENTWORTH AVE 5548 S PERRY AVE 5528 S LAFAYETTE AVE | Owned by City | RM-5 RM-5 RM-5 RM-5 RM-5 RM-5 RM-5 RM-5 | 3 GRAND BOULEVARD 4 GRAND BOULEVARD 5 GRAND BOULEVARD 5 FULLER PARK 5 FULLER PARK 5 GRAND BOULEVARD 5 FULLER PARK 6 GRAND BOULEVARD 7 GRAN | Partially Verified Unverified - Unverified - Verified - Unverified - Verified - Partially Verified Verified - Verified - Verified - Unverified - | 4/2/2004 |
| 20-03-316-019-0000 20-03-121-025-0000 20-03-123-010-0000 20-04-226-040-0000 20-04-226-018-0000 20-03-308-011-0000 20-03-308-011-0000 20-03-318-009-0000 20-03-418-008-0000 20-03-418-008-0000 20-03-118-034-0000 20-03-118-034-0000 20-03-118-034-0000 20-03-121-016-0000 20-03-121-016-0000 20-03-021-027-0000 20-16-205-033-0000 20-16-205-033-0000 20-16-206-055-0000 20-16-206-055-0000 | 4516 S CALUMET AVE 4218 S PRAIRIE AVE 4218 S PRAIRIE AVE 4043 S CALUMET AVE 3935 S DEARBORN ST 4215 S PRINCETON AVE 4228 S CALUMET AVE 4441 S MICHIGAN AVE 4525 S WABASH AVE 621 E 45TH ST 424 E 47TH ST 4108 S CALUMET AVE 4250 S WABASH AVE 5108 S PRINCETON AVE 5310 S LA SALLE ST 424 E 46TH PL 4755 S PRINCETON AVE 5548 S PERRY AVE 5548 S PERRY AVE 5548 S LAFAYETTE AVE | Owned by City | RM-5 RM-5 RM-5 RM-5 RM-5 RM-5 RM-5 RM-5 | 3 GRAND BOULEVARD 3 FORND BOULEVARD 3 FORND BOULEVARD 3 FULLER PARK 3 FULLER PARK 3 FULLER PARK 3 FULLER PARK 3 ENGLEWOOD 3 WASHINGTON PARK 3 WASHINGTON PARK | Partially Verified Unverified - Verified - Verified - Verified - Verified - Verified - Verified - Unverified - | 4/2/2004 |
| 20-03-316-019-0000 20-03-121-025-0000 20-03-121-025-0000 20-04-206-040-0000 20-04-222-018-0000 20-03-122-036-0000 20-03-308-011-0000 20-03-318-008-0000 20-03-418-008-0000 20-03-418-008-0000 20-03-418-018-0000 20-09-400-016-0000 20-09-400-016-0000 20-09-202-027-0000 20-16-206-055-0000 20-16-206-055-0000 20-16-206-055-0000 20-16-206-050-0000 | 4516 S CALUMET AVE 4218 S PRAIRIE AVE 4218 S PRAIRIE AVE 4393 S DEARBORN ST 4215 S PRINCETON AVE 4228 S CALUMET AVE 4241 S MICHIGAN AVE 4525 S WABASH AVE 621 E 45TH ST 424 E 47TH ST 4108 S CALUMET AVE 4250 S WABASH AVE 5108 S PRINCETON AVE 5310 S LA SALLE ST 424 E 45TH DI 4755 S PRINCETON AVE 5528 S PRINCETON AVE 5528 S PRINCETON AVE 5545 S LEFANYMORTH AVE 5548 S LEFANYETTE AVE 5546 S LAFANYETTE AVE 5565 S LAFANYETTE AVE | Owned by City | RM-5 RM-5 RM-5 RM-5 RM-5 RM-5 RM-5 RM-5 | 3 GRAND BOULEVARD 3 FULLER PARK 4 FULLER PARK 5 FULLER PARK 7 FULLER PARK 7 FULLER PARK 8 ENGLEWOOD 7 WASHINGTON PARK 8 WASHINGTON PARK 9 WASHINGTON PARK 8 WASHINGTON PARK | Partially Verified Unverified - Verified - Verified - Verified - Verified - Unverified - | 4/2/2004 |
| 20-03-316-019-0000 20-03-121-025-0000 20-03-323-010-0000 20-04-206-040-0000 20-04-222-018-0000 20-03-308-011-0000 20-03-313-009-0000 20-03-313-009-0000 20-03-313-009-0000 20-03-418-008-0000 20-03-422-018-0000 20-03-116-013-0000 20-03-116-013-0000 20-03-116-013-0000 20-03-116-013-0000 20-03-116-013-0000 20-03-116-013-0000 20-03-116-013-0000 20-03-121-016-0000 20-03-212-016-0000 20-16-204-029-0000 20-16-206-055-0000 20-16-206-062-0000 20-16-207-034-0000 20-16-207-034-0000 | 4516 S CALUMET AVE 4218 5 PRAIRIE AVE 4643 5 CALUMET AVE 3935 S DEARBORN ST 4215 5 PRINCETON AVE 4228 5 CALUMET AVE 4441 S MICHIGAN AVE 4428 S CALUMET AVE 4441 S MICHIGAN AVE 4525 S WABASH AVE 621 E 45TH ST 424 E 47TH ST 4108 5 CALUMET AVE 4250 S WABASH AVE 5108 S PRINCETON AVE 5310 S LA SALLE ST 424 E 46TH PL 4755 S PRINCETON AVE 5340 S LA SALLE ST 5454 S PERRY AVE 5548 S PERRY AVE 5548 S LAFAYETTE AVE 5561 S LAFAYETTE AVE 5661 S LAFAYETTE AVE 5661 S LAFAYETTE AVE | Owned by City | RM-5 RM-5 RM-5 RM-5 PD 1143 RS-3 RM-5 RM-5 RM-5 RM-5 RM-5 RM-5 RM-4 RT-4 B3-3 RM-5 RM-5 RM-5 RM-5 RM-5 RM-5 RM-5 RM-5 | 3 GRAND BOULEVARD 4 GRAND BOULEVARD 5 GRAND BOULEVARD 5 GRAND BOULEVARD 7 FULLER PARK 7 FULLER PARK 7 FULLER PARK 8 ENGLEWOOD 8 WASHINGTON PARK | Partially Verified Unverified - Unverified - Unverified - Verified Unverified - | 4/2/2004 |
| 20-03-316-019-0000 20-03-121-025-0000 20-03-123-010-0000 20-04-206-040-0000 20-04-226-018-0000 20-03-122-036-0000 20-03-308-011-0000 20-03-318-009-0000 20-03-418-008-0000 20-03-418-038-0000 20-03-118-034-0000 20-03-118-034-0000 20-03-118-034-0000 20-03-118-034-0000 20-03-108-034-034-034-034-034-034-034-034-034-034 | 4516 S CALUMET AVE 4218 S PRAIRIE AVE 4218 S PRAIRIE AVE 3935 S DEARBORN ST 4215 S PRINCETON AVE 4228 S CALUMET AVE 4241 S MICHIGAN AVE 4521 S WABASH AVE 6521 E 45TH ST 424 E 47TH ST 4210 S CALUMET AVE 4250 S WABASH AVE 5108 S PRINCETON AVE 5310 S LA SALLE ST 424 E 46TH PL 4755 S PRINCETON AVE 5547 S WENTWORTH AVE 5548 S PERRY AVE 5528 S LAFAYETTE AVE 5631 S LAFAYETTE AVE 5631 S LAFAYETTE AVE 5647 S LAFAYETTE AVE 5647 S LAFAYETTE AVE 5647 S LAFAYETTE AVE | Owned by City | RM-5 RM-5 RM-5 RM-5 RM-5 RM-5 RM-5 RM-5 | 3 GRAND BOULEVARD 4 GRAND BOULEVARD 5 GRAND BOULEVARD 5 GRAND BOULEVARD 5 GRAND BOULEVARD 6 GRAND BOULEVARD 7 GRAND BOUL | Partially Verified Unverified - Verified - Partially Verified - Verified - Verified - Unverified - | 4/2/2004 |
| 20-03-316-019-0000 20-03-121-025-0000 20-03-121-025-0000 20-04-206-040-0000 20-04-222-018-0000 20-03-122-036-0000 20-03-308-011-0000 20-03-318-008-0000 20-03-418-008-0000 20-03-418-008-0000 20-03-418-018-0000 20-09-419-018-0000 20-09-419-018-0000 20-09-419-018-0000 20-09-202-027-0000 20-16-205-033-0000 20-16-206-055-0000 20-16-206-035-0000 20-16-207-038-0000 20-16-207-038-0000 20-16-207-038-0000 20-16-207-038-0000 20-16-207-038-0000 20-16-207-038-0000 20-16-207-038-0000 20-16-207-038-0000 20-16-207-038-0000 20-16-207-038-0000 20-16-207-038-0000 20-16-207-038-0000 20-16-207-038-0000 20-16-207-038-0000 20-16-207-038-0000 20-16-207-038-0000 20-16-207-038-0000 20-16-207-038-0000 20-16-207-038-0000 | 4516 S CALUMET AVE 4218 S PRAIRIE AVE 44318 S CALUMET AVE 3935 S DEARBORN ST 4215 S PRINCETON AVE 4228 S CALUMET AVE 4241 S MICHIGAN AVE 4441 S MICHIGAN AVE 4525 S WABASH AVE 621 E 45TH ST 424 E 47TH ST 4108 S CALUMET AVE 4250 S WABASH AVE 5108 S PRINCETON AVE 5310 S LA SALLE ST 424 E 45TH PL 4755 S PRINCETON AVE 5545 S PRINCETON AVE 5548 S PERRY AVE 5548 S LAFAYETTE AVE 5647 S LAFAYETTE AVE | Owned by City | RM-5 RM-5 RM-5 RM-5 RM-5 RM-5 RM-5 RM-5 | 3 GRAND BOULEVARD 3 FULLER PARK 3 WASHINGTON PARK | Partially Verified Unverified - Verified - Verified - Unverified - | 4/2/2004 |
| 20-03-316-019-0000 20-03-121-025-0000 20-03-323-010-0000 20-04-206-040-0000 20-04-222-018-0000 20-03-308-011-0000 20-03-313-009-0000 20-03-313-009-0000 20-03-313-009-0000 20-03-418-008-0000 20-03-418-018-0000 20-03-419-018-0000 20-03-419-018-0000 20-03-03-018-008-0000 20-03-03-018-008-0000 20-03-03-03-03-03-03-03-03-03-03-03-03-03 | 4516 S CALUMET AVE 4218 5 PRAIRIE AVE 4643 5 CALUMET AVE 3935 S DEARBORN ST 4215 5 PRINCETON AVE 4228 5 CALUMET AVE 4441 S MICHIGAN AVE 4428 S CALUMET AVE 4441 S MICHIGAN AVE 4525 S WABASH AVE 621 E 45TH ST 424 E 47TH ST 4108 5 CALUMET AVE 4250 S WABASH AVE 5108 S PRINCETON AVE 5310 S LA SALLE ST 424 E 46TH PL 4755 S PRINCETON AVE 5340 S LA SALLE ST 5465 S PRINCETON AVE 5547 S VENTWORTH AVE 5548 S PERRY AVE 5548 S PERRY AVE 5548 S LAFAYETTE AVE 5561 S LAFAYETTE AVE 5667 S LAFAYETTE AVE | Owned by City | RM-5 RM-5 RM-5 RM-5 PD 1143 RS-3 RM-5 RM-5 RM-5 RM-5 RT-4 RT-4 B3-3 RM-5 RM-5 RM-5 RM-5 RM-5 RM-5 RM-5 RM-5 | 3 GRAND BOULEVARD 4 GRAND BOULEVARD 5 GRAND BOULEVARD 5 GRAND BOULEVARD 6 GRAND BOULEVARD 7 GRAND BOULEVARD 7 GRAND BOULEVARD 7 FULLER PARK 7 FULLER PARK 7 FULLER PARK 8 FULLER PARK 9 FULLER PARK 9 FULLER PARK 1 FULLER PARK 1 STAND BOULEVARD 1 WASHINGTON PARK 1 WASHINGTON PARK 1 WASHINGTON PARK 2 WASHINGTON PARK 3 WASHINGTON PARK 3 WASHINGTON PARK 4 WASHINGTON PARK 5 WASHINGTON PARK 6 WASHINGTON PARK 6 WASHINGTON PARK 7 WASHINGTON PARK 8 WASHINGTON PARK 8 WASHINGTON PARK 9 WASHINGTON PARK 9 WASHINGTON PARK 1 WASHINGTON PARK 2 WASHINGTON PARK 3 WASHINGTON PARK 3 WASHINGTON PARK 4 WASHINGTON PARK 5 WASHINGTON PARK 6 WASHINGTON PARK 6 WASHINGTON PARK 7 WASHINGTON PARK 8 WASHINGTON PARK 9 WASHINGTON PARK | Partially Verified Unverified - Unverified - Unverified - Verified Unverified - Verified - Verified Verified Verified - Unverified - | 4/2/2004 |
| 20-03-316-019-0000 20-03-121-025-0000 20-04-206-040-0000 20-04-206-040-0000 20-04-222-018-0000 20-03-308-011-0000 20-03-318-009-0000 20-03-318-008-0000 20-03-422-018-0000 20-03-422-018-0000 20-03-418-038-0000 20-03-418-038-0000 20-03-118-034-0000 20-03-118-034-0000 20-03-118-034-0000 20-03-421-016-0000 20-09-419-018-0000 20-03-421-016-0000 20-03-421-016-0000 20-16-205-033-0000 20-16-205-033-0000 20-16-207-038-0000 20-16-207-038-0000 20-16-207-038-0000 20-16-207-038-0000 20-16-207-038-0000 20-16-207-038-0000 20-16-207-038-0000 20-16-207-038-0000 20-16-207-038-0000 20-10-207-038-0000 20-10-207-038-0000 20-03-407-023-0000 20-03-407-023-0000 | 4516 S CALUMET AVE 4218 S PRAIRIE AVE 4218 S PRAIRIE AVE 3935 S DEARBORN ST 4215 S PRINCETON AVE 4228 S CALUMET AVE 4241 S MICHIGAN AVE 4525 S WABASH AVE 621 E 45TH ST 424 E 47TH ST 420 S CALUMET AVE 4250 S WABASH AVE 5108 S PRINCETON AVE 5108 S PRINCETON AVE 5310 S LA SALLE ST 424 E 46TH PL 4755 S PRINCETON AVE 5547 S WENTWORTH AVE 5548 S PERRY AVE 5548 S LAFAVETTE AVE 5631 S LAFAVETTE AVE 5631 S LAFAVETTE AVE 5631 S LAFAVETTE AVE 5637 S LAFAVETTE AVE 5638 S LAFAVETTE AVE 5638 S LAFAVETTE AVE 5638 S LAFAVETTE AVE 5631 S LAFAVETTE AVE 5631 S LAFAVETTE AVE 5631 S LAFAVETTE AVE 5631 S LAFAVETTE AVE 5632 S VERNON AVE | Owned by City | RM-5 RM-5 RM-5 RM-5 RM-5 RM-5 RM-5 RM-5 | 3 GRAND BOULEVARD 4 GRAND BOULEVARD 5 GRAND BOULEVARD 5 GRAND BOULEVARD 6 GRAND BOULEVARD 7 FULLER PARK 7 FULLER PARK 8 FULLER PARK 9 FULLER PARK 9 FULLER PARK 1 FULLER PARK 1 WASHINGTON PARK 1 WASHINGTON PARK 1 WASHINGTON PARK 2 WASHINGTON PARK 3 WASHINGTON PARK 3 WASHINGTON PARK 3 WASHINGTON PARK 4 WASHINGTON PARK 5 WASHINGTON PARK 6 WASHINGTON PARK 7 WASHINGTON PARK 8 WASHINGTON PARK 9 WASHINGTON PARK | Partially Verified Unverified - Verified - Partially Verified - Verified - Verified - Unverified - | 4/2/2004 |
| 20-03-316-019-0000 20-03-121-025-0000 20-03-121-025-0000 20-04-206-040-0000 20-04-222-018-0000 20-03-308-011-0000 20-03-313-009-0000 20-03-318-008-0000 20-03-418-008-0000 20-03-418-008-0000 20-03-418-018-0000 20-09-419-018-0000 20-09-419-018-0000 20-09-419-018-0000 20-09-202-027-0000 20-16-204-029-0000 20-16-204-029-0000 20-16-206-055-0000 20-16-207-034-0000 20-16-207-034-0000 20-16-207-034-0000 20-16-207-034-0000 20-16-207-034-0000 20-16-207-034-0000 20-16-207-034-0000 20-13-34-30-017-0000 20-3407-023-00000 20-03-407-023-00000 20-03-407-023-00000 20-03-407-023-00000 20-13-34-306-016-00000 17-33-306-016-00000 | 4516 S CALUMET AVE 4218 5 PRAIRIE AVE 43935 S DEARBORN ST 4215 5 PRINCETON AVE 4228 S CALUMET AVE 4241 S PRAIRIE AVE 4241 S MCHIGAN AVE 4252 S WABASH AVE 621 E 45TH ST 426 E 47TH ST 4108 S CALUMET AVE 4350 S WABASH AVE 5108 S PRINCETON AVE 5310 S LA SALLE ST 424 E 46TH PL 4755 S PRINCETON AVE 5548 S PERRY AVE 5548 S LAFAYETTE AVE 5548 S LAFAYETTE AVE 5647 S LAFAYETTE 56 | Owned by City | RM-5 RM-5 RM-5 RM-5 RM-5 RM-5 RM-5 RM-5 | 3 GRAND BOULEVARD 3 FULLER PARK 3 FULLER PARK 3 FULLER PARK 3 FULLER PARK 3 WASHINGTON PARK 3 GRAND BOULEVARD 3 GRAND BOULEVARD 3 GRAND BOULEVARD 3 GRAND BOULEVARD | Partially Verified Unverified - Partially Verified - Verified - Verified - Unverified - | 4/2/2004 |
| 20-03-316-019-0000 20-03-121-025-0000 20-03-123-010-0000 20-04-206-040-0000 20-04-222-018-0000 20-03-308-011-0000 20-03-313-009-0000 20-03-313-009-0000 20-03-313-009-0000 20-03-418-008-0000 20-03-418-008-0000 20-03-419-018-0000 20-09-400-016-0000 20-09-400-016-0000 20-09-202-027-0000 20-16-204-029-0000 20-16-206-055-0000 20-16-206-055-0000 20-16-207-034-0000 20-16-207-034-0000 20-16-207-034-0000 20-16-207-034-0000 20-16-207-034-0000 20-16-207-034-0000 20-13-34-30-017-0000 20-3-407-023-0000 20-3-407-023-0000 21-33-43-03-016-00000 17-33-43-09-049-0000 | 4516 S CALUMET AVE 4218 5 PRAIRIE AVE 4643 5 CALUMET AVE 3935 S DEARBORN ST 4215 5 PRINCETON AVE 4228 5 CALUMET AVE 4441 S MICHIGAN AVE 4428 S CALUMET AVE 4441 S MICHIGAN AVE 4525 S WABASH AVE 621 E 45TH ST 424 E 47TH ST 4108 5 CALUMET AVE 4250 S WABASH AVE 5108 S PRINCETON AVE 5310 S LA SALLE ST 424 E 46TH PL 4755 S PRINCETON AVE 5340 S LA SALLE ST 545 S PERRY AVE 5548 S PERRY AVE 5548 S PERRY AVE 5548 S LAFAYETTE AVE 5563 S LAFAYETTE AVE 5667 S LAFAYETTE AVE 5657 S | Owned by City | RM-5 RM-5 RM-5 RM-5 PD 1143 RS-3 RM-5 RM-5 RM-5 RM-5 RM-5 RM-5 RM-5 RM-5 | 3 GRAND BOULEVARD 4 GRAND BOULEVARD 5 GRAND BOULEVARD 5 GRAND BOULEVARD 6 GRAND BOULEVARD 7 GRAND BOULEVARD 7 GRAND BOULEVARD 8 GRAND BOULEVARD 9 FULLER PARK 9 FULLER PARK 1 FULLER PARK 1 FULLER PARK 2 FULLER PARK 3 WASHINGTON PARK 3 WASHINGTON PARK 3 WASHINGTON PARK 4 WASHINGTON PARK 5 WASHINGTON PARK 6 WASHINGTON PARK 7 WASHINGTON PARK 8 WASHINGTON PARK 9 WASHINGTON PARK 9 WASHINGTON PARK 1 WASHINGTON PARK 1 WASHINGTON PARK 1 WASHINGTON PARK 2 WASHINGTON PARK 3 WASHINGTON PARK 4 WASHINGTON PARK 5 WASHINGTON PARK 6 WASHINGTON PARK 7 WASHINGTON PARK 8 WASHINGTON PARK 9 WASHINGTON PARK 1 WASHINGTON PARK 1 WASHINGTON PARK 1 WASHINGTON PARK 2 WASHINGTON PARK 3 WASHINGTON PARK 4 WASHINGTON PARK 5 WASHINGTON PARK 6 GRAND BOULEVARD 6 GRAND BOULEVARD 7 GRAND BOULEVARD | Partially Verified Unverified - Unverified - Unverified - Verified Unverified - Verified - Unverified - | 4/2/2004 |
| 20-03-316-019-0000 20-03-121-025-0000 20-03-121-025-0000 20-04-206-040-0000 20-04-206-040-0000 20-03-122-036-0000 20-03-308-011-0000 20-03-318-009-0000 20-03-418-008-0000 20-03-418-008-0000 20-03-118-034-0000 20-03-118-034-0000 20-03-118-034-0000 20-03-118-034-0000 20-03-12-016-0000 20-03-12-016-0000 20-03-202-0000 20-16-205-033-0000 20-16-205-033-0000 20-16-207-038-0000 20-16-207-038-0000 20-16-207-038-0000 20-16-207-038-0000 20-16-207-038-0000 20-16-207-038-0000 20-16-207-038-0000 20-16-207-038-0000 20-16-207-038-0000 20-16-207-038-0000 20-16-207-038-0000 21-34-303-017-0000 20-03-407-023-0000 21-34-306-016-0000 21-34-306-016-0000 21-34-306-016-0000 21-34-306-016-0000 21-34-309-049-0000 20-04-403-004-0000 | 4516 S CALUMET AVE 4218 S PRAIRIE AVE 4218 S PRAIRIE AVE 3935 S DEARBORN ST 4215 S PRINCETON AVE 4228 S CALUMET AVE 4241 S MICHIGAN AVE 4525 S WABASH AVE 621 E 45TH ST 424 E 47TH ST 426 E 47TH ST 427 S PRINCETON AVE 4525 S WABASH AVE 5108 S PRINCETON AVE 5108 S PRINCETON AVE 5467 S WERNYORTH AVE 5548 S PRINCETON AVE 5547 S WERNYORTH AVE 5548 S LAFAVETTE AVE 5647 S LAFAVETTE AVE 5657 S LAFAVETTE AVE 12 E 36TH PL 431 E 44TH ST 4361 S INDIANA AVE 217 W 43RD PL | Owned by City | RM-5 RM-5 RM-5 RM-5 RM-5 RM-5 RM-5 RM-5 | 3 GRAND BOULEVARD 4 GRAND BOULEVARD 5 FULLER PARK 5 FULLER PARK 7 EVILLER PARK 8 WASHINGTON PARK 9 WASHINGTON PARK 9 WASHINGTON PARK 10 WASHIN | Partially Verified Unverified - Verified - Partially Verified - Verified - Verified - Unverified - | 4/2/2004 |
| 20-03-316-019-0000 20-03-121-025-0000 20-03-121-025-0000 20-04-206-040-0000 20-04-222-018-0000 20-03-308-011-0000 20-03-308-011-0000 20-03-318-009-0000 20-03-418-008-0000 20-03-418-008-0000 20-03-418-018-0000 20-09-419-018-0000 20-09-419-018-0000 20-09-419-018-0000 20-09-202-027-0000 20-16-205-033-0000 20-16-206-055-0000 20-16-207-034-0000 20-16-207-034-0000 20-16-207-034-0000 20-16-207-038-0000 20-16-207-038-0000 20-13-43-30-017-0000 20-03-440-025-0000 17-34-308-016-0000 17-34-309-049-00000 21-034-300-0400000 20-04-403-000000000000000000000000000000 | 4516 S CALUMET AVE 4218 S PRAIRIE AVE 43935 S DEARBORN ST 4215 S PRINCETON AVE 4228 S CALUMET AVE 4241 S PRINCETON AVE 4228 S CALUMET AVE 4441 S MICHIGAN AVE 4525 S WABASH AVE 621 E 45TH ST 42 E 4 ATTH ST 4108 S CALUMET AVE 4250 S WABASH AVE 5108 S PRINCETON AVE 5310 S LA SALLE ST 424 E 46TH PL 4755 S PRINCETON AVE 5548 S PERRY AVE 5548 S LAFAYETTE AVE 5548 S LAFAYETTE AVE 5647 S LAFAYETTE AVE 12 E 36TH PL 3316 S LAFAYETTE AVE 12 E 36TH PL 3615 I SINDIANA AVE 217 W 43RD PL 4738 S PRINCETON AVE | Owned by City | RM-5 RM-5 RM-5 RM-5 RM-5 RM-5 RM-5 RM-5 | 3 GRAND BOULEVARD 3 FULLER PARK 4 FULLER PARK 5 ENGLEWOOD 5 WASHINGTON PARK 6 WASHINGTON PARK 7 WASHINGTON PARK 7 WASHINGTON PARK 8 WASHINGTON PARK 9 WASHINGTON PARK 9 WASHINGTON PARK 10 WASHINGTON PARK 11 WASHINGTON PARK 12 WASHINGTON PARK 13 WASHINGTON PARK 14 WASHINGTON PARK 15 WASHINGTON PARK 16 WASHINGTON PARK 17 WASHINGTON PARK 18 WASHINGTON PARK 19 WASHINGTON PARK 20 WASHINGTON PARK 3 WASHINGTON PARK 3 WASHINGTON PARK 4 WASHINGTON PARK 5 DOUGLAS 5 GRAND BOULEVARD 6 GRAND BOULEVARD 7 GRA | Partially Verified Unverified - Verified - Verified - Unverified - | 4/2/2004 |
| 20-03-316-019-0000 20-03-121-025-0000 20-03-323-010-0000 20-04-206-040-0000 20-04-222-018-0000 20-03-308-011-0000 20-03-313-009-0000 20-03-313-009-0000 20-03-313-009-0000 20-03-418-008-0000 20-03-422-018-0000 20-03-418-018-0000 20-03-418-018-0000 20-03-419-018-0000 20-09-400-016-0000 20-09-419-018-0000 20-09-202-027-0000 20-16-206-055-0000 20-16-206-055-0000 20-16-207-034-0000 20-16-207-034-0000 20-16-207-034-0000 20-16-207-034-0000 20-13-34-303-017-0000 20-03-407-023-0000 20-03-407-023-0000 21-33-43-03-016-00000 17-34-309-049-0000 20-09-201-050-0000 21-09-201-050-0000 | 4516 S CALUMET AVE 4218 S PRAIRIE AVE 4218 S PRAIRIE AVE 43935 S DEARBORN ST 4215 S PRINCETON AVE 4228 S CALUMET AVE 4241 S MICHIGAN AVE 4228 S CALUMET AVE 4441 S MICHIGAN AVE 4251 S WABASH AVE 621 E 45TH ST 424 E 47TH ST 420 S WABASH AVE 5108 S PRINCETON AVE 5310 S LA SALLE ST 424 E 46TH PL 4755 S PRINCETON AVE 5548 S PERRY AVE 5548 S PERRY AVE 5548 S LAFAYETTE AVE 5548 S LAFAYETTE AVE 5631 S LAFAYETTE AVE 12 E 36TH PL 431 E 44TH ST 4322 S VERNON AVE 17 E 36TH PL 4738 S PRINCETON AVE 4738 S PRINCETON AVE 4738 S PRINCETON AVE | Owned by City | RM-5 RM-5 RM-5 RM-5 RM-5 PD 1143 RS-3 RM-5 RM-5 RM-5 RM-5 RM-5 RT-4 RT-4 RT-4 RT-4 RT-4 RT-5 RM-5 RM-5 RM-5 RM-5 RM-5 RM-5 RM-5 RM | 3 GRAND BOULEVARD 4 GRAND BOULEVARD 5 GRAND BOULEVARD 5 GRAND BOULEVARD 6 GRAND BOULEVARD 7 FULLER PARK 7 FULLER PARK 8 FULLER PARK 9 FULLER PARK 9 FULLER PARK 9 WASHINGTON PARK 9 WASHINGTON PARK 9 WASHINGTON PARK 10 WASHINGTON PARK 11 WASHINGTON PARK 12 WASHINGTON PARK 13 WASHINGTON PARK 14 WASHINGTON PARK 15 WASHINGTON PARK 16 WASHINGTON PARK 17 WASHINGTON PARK 18 WASHINGTON PARK 18 WASHINGTON PARK 28 WASHINGTON PARK 39 WASHINGTON PARK 31 WASHINGTON PARK 31 WASHINGTON PARK 32 WASHINGTON PARK 33 WASHINGTON PARK 34 WASHINGTON PARK 35 WASHINGTON PARK 36 GRAND BOULEVARD 36 GRAND BOULEVARD 37 GRAND BOULEVARD 38 FULLER PARK 38 FULLER PARK 39 GRAND BOULEVARD 31 GRAND BOULEVARD 31 FULLER PARK 31 FULLER PARK 31 GRAND BOULEVARD | Partially Verified Unverified - Verified - Verified - Unverified - | 4/2/2004 |
| 20-03-316-019-0000 20-03-121-025-0000 20-03-123-010-0000 20-04-206-040-0000 20-04-226-018-0000 20-03-122-036-0000 20-03-308-011-0000 20-03-318-009-0000 20-03-418-008-0000 20-03-416-013-0000 20-03-116-013-0000 20-03-116-013-0000 20-03-116-013-0000 20-03-121-016-0000 20-03-202-0000 20-03-202-0000 20-16-205-033-0000 20-16-205-033-0000 20-16-207-038-0000 20-16-207-038-0000 20-16-207-038-0000 20-16-207-038-0000 20-16-207-038-0000 21-34-303-017-0000 20-03-407-023-0000 21-34-303-017-0000 20-03-407-023-0000 20-03-407-023-0000 20-03-407-023-0000 20-03-407-023-0000 20-03-407-023-0000 20-03-407-023-0000 20-03-407-023-0000 20-03-407-023-0000 20-03-407-023-0000 20-03-407-023-0000 20-03-407-023-0000 20-03-407-023-0000 20-03-407-023-0000 20-03-407-023-0000 20-03-407-023-0000 20-03-407-023-0000 20-03-407-03-0000 20-03-407-03-0000 | 4516 S CALUMET AVE 4218 S PRAIRIE AVE 4218 S PRAIRIE AVE 4393 S DEARBORN ST 4215 S PRINCETON AVE 4228 S CALUMET AVE 4241 S MICHIGAN AVE 44525 S WABASH AVE 621 E 45TH ST 424 E 47TH ST 426 E 47TH ST 427 S PRINCETON AVE 4250 S WABASH AVE 5108 S PRINCETON AVE 5108 S PRINCETON AVE 5108 S PRINCETON AVE 5467 S WENTWORTH AVE 5548 S PERRY AVE 5548 S LAFAYETTE AVE 5647 S LAFAYETTE AVE 5647 S WENTWORTH AVE 5648 S LAFAYETTE AVE 5647 S LAFAYETTE AVE 5646 S LAFAYETTE AVE 5647 S LAFAYETTE AVE 5637 S LAFAYETTE AVE 5647 S LAFAYETTE AVE 5648 S LAFAYETTE AVE 5649 S LAFAYETTE AVE 5641 S LAFAYETTE AVE 5647 S LAFAYETTE AVE 5657 S LAFAYETTE AVE 12 E 36TH PL 431 E 44TH ST 431 E 44TH ST 432 S VERNON AVE 17 E 36TH PL 4738 S PRINCETON AVE 4738 S PRINCETON AVE 4957 S PRAIRIE AVE | Owned by City | RM-5 RM-5 RM-5 RM-5 RM-5 RM-5 RM-5 RM-5 | 3 GRAND BOULEVARD 3 FULLER PARK 4 FULLER PARK 5 FULLER PARK 5 WASHINGTON PARK 5 WASHINGTON PARK 6 WASHINGTON PARK 7 WASHINGTON PARK 8 WASHINGTON PARK 9 WASHINGTON PARK 9 WASHINGTON PARK 10 WASHINGTON PARK 11 WASHINGTON PARK 11 WASHINGTON PARK 12 WASHINGTON PARK 13 WASHINGTON PARK 14 WASHINGTON PARK 15 WASHINGTON PARK 15 WASHINGTON PARK 16 WASHINGTON PARK 17 WASHINGTON PARK 18 WASHINGTON PARK | Partially Verified Unverified - Verified - Verified - Verified - Verified - Verified - Unverified - | 4/2/2004 |
| 20-03-316-019-0000 20-03-121-025-0000 20-03-121-025-0000 20-04-206-040-0000 20-04-222-018-0000 20-03-122-036-0000 20-03-308-011-0000 20-03-313-009-0000 20-03-318-008-0000 20-03-418-008-0000 20-03-418-008-0000 20-09-400-016-0000 20-09-409-016-0000 20-09-419-018-0000 20-09-419-018-0000 20-09-202-027-0000 20-16-204-029-0000 20-16-206-035-0000 20-16-206-035-0000 20-16-207-034-0000 20-16-207-034-0000 20-16-207-034-0000 20-16-207-034-0000 20-13-34-309-049-0000 21-34-30-017-0000 20-03-407-025-0000 21-34-309-049-0000 20-03-407-025-0000 21-34-309-049-0000 20-03-0000 20-01-016-016-0000 21-31-35-0000 20-01-016-016-0000 20-01-016-016-0000 20-01-016-016-0000 20-01-016-016-0000 20-01-016-016-0000 20-01-015-00000 20-01-015-00000 20-01-015-00000 20-01-015-00000 20-01-015-00000 20-01-015-00000 20-01-015-00000 20-01-015-00000 | 4516 S CALUMET AVE 4218 5 PRAIRIE AVE 4643 S CALUMET AVE 3935 S DEARBORN ST 4215 5 PRINCETON AVE 4228 S CALUMET AVE 4241 S MCHIGAN AVE 4421 S MCHIGAN AVE 4525 S WABASH AVE 621 E 45TH ST 42 E 4 ATTH ST 4108 S CALUMET AVE 5108 S PRINCETON AVE 5310 S LA SALLE ST 424 E 46TH PL 4755 S PRINCETON AVE 5548 S PERRY AVE 5548 S LAFAYETTE AVE 5548 S LAFAYETTE AVE 5547 S LAFAYETTE AVE 5647 S PRAIRIE AVE 5162 S CALUMET AVE 5162 S CALUMET AVE 5162 S CALUMET AVE | Owned by City | RM-5 RM-5 RM-5 RM-5 RM-5 RM-5 RM-5 RM-5 | 3 GRAND BOULEVARD 4 GRAND BOULEVARD 5 GRAND BOULEVARD 5 GRAND BOULEVARD 6 GRAND BOULEVARD 7 GRAND GRAN | Partially Verified Unverified - Unverified - Unverified - Verified Unverified - Verified Verified - Unverified - | 4/2/2004 |
| 20-03-316-019-0000 20-03-121-025-0000 20-03-123-010-0000 20-04-226-040-0000 20-04-226-040-0000 20-03-122-036-0000 20-03-308-011-0000 20-03-318-009-0000 20-03-418-038-0000 20-03-418-038-0000 20-03-418-038-0000 20-03-118-034-0000 20-03-118-034-0000 20-03-118-034-0000 20-03-118-034-0000 20-03-121-016-0000 20-03-121-016-0000 20-03-03-03-03-03-03-03-03-03-03-03-03-03 | 4516 S CALUMET AVE 4218 S PRAIRIE AVE 4218 S PRAIRIE AVE 43935 S DEARBORN ST 4215 S PRINCETON AVE 4228 S CALUMET AVE 4241 S MICHIGAN AVE 4228 S CALUMET AVE 4441 S MICHIGAN AVE 4251 S WABASH AVE 621 E 45TH ST 424 E 47TH ST 420 S WABASH AVE 5108 S PRINCETON AVE 5310 S LA SALLE ST 424 E 46TH PL 4755 S PRINCETON AVE 5340 S PRINCETON AVE 5548 S PERRY AVE 5548 S LAFAYETTE AVE 5548 S LAFAYETTE AVE 5631 S LAFAYETTE AVE 5632 S LAFAYETTE AVE 5631 S LAFAYETTE AVE 5632 S LAFAYETTE AVE 5635 S LAFAYETTE AVE 5631 S LAFAYETTE AVE 5632 S CALUMET AVE 5163 S CALUMET AVE 5145 S PRINCETON AVE | Owned by City | RM-5 RM-5 RM-5 RM-5 RM-5 RM-5 RM-5 RM-5 | 3 GRAND BOULEVARD 4 GRAND BOULEVARD 5 GRAND BOULEVARD 5 GRAND BOULEVARD 6 GRAND BOULEVARD 7 SPULER PARK 7 SPULER PARK 8 ENGLEWOOD 7 WASHINGTON PARK 8 WASHINGTON PARK 9 WASHINGTON PARK 10 WASHINGTON PARK 11 WASHINGTON PARK 11 WASHINGTON PARK 12 WASHINGTON PARK 13 WASHINGTON PARK 14 WASHINGTON PARK 15 WASHINGTON PARK 16 WASHINGTON PARK 17 WASHINGTON PARK 18 WASHINGTON PARK 19 WASHINGTON PARK 20 WASHINGTON PARK 3 WASHINGTON PARK 3 WASHINGTON PARK 4 WASHINGTON PARK 5 GRAND BOULEVARD 6 GRAND BOULEVARD 7 SPULLER PARK | Partially Verified Unverified - Verified - Verified - Unverified - | 4/2/2004 |
| 20-03-316-019-0000 20-03-121-025-0000 20-03-123-010-0000 20-04-206-040-0000 20-04-226-018-0000 20-03-122-036-0000 20-03-308-011-0000 20-03-318-009-0000 20-03-318-009-0000 20-03-418-008-0000 20-03-418-008-0000 20-03-416-013-0000 20-03-416-013-0000 20-03-419-016-0000 20-03-421-016-0000 20-03-421-016-0000 20-03-421-016-0000 20-03-421-016-0000 20-16-205-033-0000 20-16-206-055-0000 20-16-207-038-0000 20-16-207-038-0000 20-16-207-038-0000 20-16-207-038-0000 20-16-207-038-0000 20-16-207-038-0000 20-16-207-038-0000 20-13-43-03-017-0000 20-03-407-023-0000 21-34-306-016-0000 17-34-306-016-0000 17-34-309-049-0000 20-09-901-050-0000 20-10-116-016-0000 20-10-116-016-0000 20-10-116-016-0000 20-09-410-025-0000 20-09-416-003-0000 20-09-416-003-0000 | 4516 S CALUMET AVE 4218 S PRAIRIE AVE 4218 S PRAIRIE AVE 4393 S DEARBORN ST 4215 S PRINCETON AVE 4228 S CALUMET AVE 4228 S CALUMET AVE 4441 S MICHIGAN AVE 4525 S WABASH AVE 621 E 45TH ST 424 E 47TH ST 4108 S CALUMET AVE 4250 S WABASH AVE 5108 S PRINCETON AVE 5310 S LA SALLE ST 424 E 46TH PL 4755 S PRINCETON AVE 5547 S WENTWORTH AVE 5548 S PERRY AVE 5548 S LAFAVETTE AVE 5647 S LAFAVETTE AVE 5648 S LAFAVETTE AVE 5649 S LAFAVETTE AVE 5649 S LAFAVETTE AVE 5657 S LAFAVETTE AVE 5647 S LAFAVETTE AVE 5657 S LAFAVETTE AVE 5658 S LAFAVETTE AVE 5659 S LAFAVETTE AVE 5650 S LAFAVETT | Owned by City | RM-5 RM-5 RM-5 RM-5 RM-5 RM-5 RM-5 RM-5 | 3 GRAND BOULEVARD 3 FULLER PARK 4 FULLER PARK 5 ENGLEWOOD 5 WASHINGTON PARK 5 WASHINGTON PARK 5 WASHINGTON PARK 6 WASHINGTON PARK 7 WASHINGTON PARK 8 WASHINGTON PARK 9 WASHINGTON PARK 9 WASHINGTON PARK 10 WASHINGTON PARK 11 WASHINGTON PARK 11 WASHINGTON PARK 12 WASHINGTON PARK 13 GRAND BOULEVARD 13 GRAND BOULEVARD 14 GRAND BOULEVARD 15 GRAND BOULEVARD 16 GRAND BOULEVARD 17 WASHINGTON PARK 17 WASHINGTON PARK 18 FULLER PARK | Partially Verified Unverified - Verified - Verified - Verified - Verified - Verified - Unverified - | 4/2/2004 |
| 20-03-316-019-0000 20-03-121-025-0000 20-03-121-025-0000 20-04-226-040-0000 20-04-226-018-0000 20-03-122-036-0000 20-03-308-011-0000 20-03-313-009-0000 20-03-418-008-0000 20-03-418-008-0000 20-03-418-008-0000 20-03-416-013-0000 20-09-410-016-0000 20-09-419-018-0000 20-09-419-018-0000 20-16-204-029-0000 20-16-206-055-0000 20-16-206-055-0000 20-16-207-034-0000 20-16-207-034-0000 20-16-207-034-0000 20-16-207-034-0000 20-13-34-309-049-0000 20-03-407-023-0000 20-03-407-023-0000 20-03-407-023-0000 20-03-407-023-0000 20-03-407-023-0000 20-03-407-023-0000 20-03-407-023-0000 20-03-407-023-0000 20-03-407-023-0000 20-03-407-023-0000 20-03-407-023-0000 20-03-407-023-0000 20-03-407-023-0000 20-03-407-023-0000 20-03-407-023-0000 20-03-407-023-0000 20-03-407-035-035-0000 20-03-416-003-0000 20-03-416-003-0000 20-03-416-003-0000 20-03-416-003-0000 20-03-416-003-0000 | 4516 S CALUMET AVE 4218 5 PRAIRIE AVE 4643 S CALUMET AVE 3935 S DEARBORN ST 4215 5 PRINCETON AVE 4228 S CALUMET AVE 4241 S MCHIGAN AVE 4421 S MCHIGAN AVE 4525 S WABASH AVE 621 E 45TH ST 42 E 47TH ST 4108 S CALUMET AVE 4250 S WABASH AVE 5108 S PRINCETON AVE 5310 S LA SALLE ST 424 E 46TH PL 4755 S PRINCETON AVE 5545 S PRINCETON AVE 5547 S WENTWORTH AVE 5548 S PERRY AVE 5548 S LAFAYETTE AVE 5546 S LAFAYETTE AVE 5647 S PARINCETON AVE 4957 S PRAIRIE AVE 5162 S CALUMET AVE 5162 S CALUMET AVE 5163 S FRINCETON AVE 5309 S S HINLEDS AVE | Owned by City | RM-5 RM-5 RM-5 RM-5 RM-5 PD 1143 RS-3 RM-5 RM-5 RT-4 RT-4 B3-3 RM-5 RM-5 RM-5 RM-5 RM-5 RM-5 RM-5 RM-5 | 3 GRAND BOULEVARD 4 GRAND BOULEVARD 5 GRAND BOULEVARD 5 GRAND BOULEVARD 6 GRAND BOULEVARD 7 GRAND BOULEVARD 7 GRAND BOULEVARD 7 GRAND BOULEVARD 7 FULLER PARK 8 FULLER PARK 9 WASHINGTON PARK 9 WASHINGTON PARK 10 FULLER PARK | Partially Verified Unverified - | 4/2/2004 |
| 20-03-316-019-0000 20-03-121-025-0000 20-03-123-010-0000 20-04-206-040-0000 20-04-226-018-0000 20-03-122-036-0000 20-03-308-011-0000 20-03-318-009-0000 20-03-418-038-0000 20-03-418-038-0000 20-03-418-038-0000 20-03-118-034-0000 20-03-118-034-0000 20-03-118-034-0000 20-03-118-034-0000 20-03-121-016-0000 20-03-202-027-0000 20-16-205-033-0000 20-16-205-033-0000 20-16-207-038-0000 20-16-207-038-0000 20-16-207-038-0000 20-16-207-038-0000 20-13-34-303-017-0000 20-03-407-023-0000 21-34-303-017-0000 20-03-407-023-0000 20-03-407-023-0000 20-03-407-035-0000 20-03-407-035-0000 20-03-407-035-0000 20-03-407-035-0000 20-03-407-035-0000 20-03-407-035-0000 20-03-407-035-0000 20-03-407-035-0000 20-03-407-035-0000 20-03-407-035-0000 20-03-407-030-0000 20-03-416-003-0000 20-03-110-035-0000 20-03-110-035-0000 | 4516 S CALUMET AVE 4218 S PRAIRIE AVE 4218 S PRAIRIE AVE 4043 S CALUMET AVE 3935 S DEARBORN ST 4215 S PRINCETON AVE 4228 S CALUMET AVE 4441 S MICHIGAN AVE 4521 S WABASH AVE 621 E 45TH ST 424 E 47TH ST 420 S CALUMET AVE 450 S WABASH AVE 5108 S PRINCETON AVE 5310 S LA SALLE ST 424 E 46TH PL 4755 S PRINCETON AVE 5340 S PRINCETON AVE 5547 S WENTWORTH AVE 5548 S PERRY AVE 5548 S LAFAYETTE AVE 5641 S LAFAYETTE AVE 5631 S LAFAYETTE AVE 5631 S LAFAYETTE AVE 5631 S LAFAYETTE AVE 5631 S LAFAYETTE AVE 5632 S LAFAYETTE AVE 5635 S LAFAYETTE AVE 5647 S LAFAYETTE AVE 5647 S LAFAYETTE AVE 5648 S JAFAYETTE AVE 5649 S JAFAYETTE AVE 5649 S JAFAYETTE AVE 5641 S LAFAYETTE AVE 5645 S LAFAYETTE AVE 5645 S LAFAYETTE AVE 5645 S LAFAYETTE AVE 5647 S LAFAYETTE AVE 5648 S JAFAYETTE AVE 5648 S JAFAYETTE AVE 5649 S JAFAYETTE AVE 5649 S JAFAYETTE AVE 5641 S INDIANA AVE 217 W 43RD PL 4738 S PRINCETON AVE 4350 S SPRINCETON AVE 5309 S SHINCETON AVE 5309 S SHINCIANO AVE | Owned by City | RM-5 RM-5 RM-5 RM-5 RM-5 PD 1143 RS-3 RM-5 RM-5 RM-5 RM-5 RM-5 RM-5 RM-5 RM-5 | 3 GRAND BOULEVARD 3 FULLER PARK 4 FULLER PARK 5 FULLER PARK 5 WASHINGTON PARK 6 WASHINGTON PARK 7 WASHINGTON PARK 8 WASHINGTON PARK 9 WASHINGTON PARK 9 WASHINGTON PARK 10 WASHINGTON PARK 10 WASHINGTON PARK 11 WASHINGTON PARK 12 WASHINGTON PARK 13 WASHINGTON PARK 14 WASHINGTON PARK 15 GRAND BOULEVARD 16 GRAND BOULEVARD 17 GRAND BOULEVARD 18 GRAND BOULE | Partially Verified Unverified - Verified - Verified - Unverified - | 4/2/2004 |
| 20-03-316-019-0000 20-03-121-025-0000 20-03-123-010-0000 20-04-206-040-0000 20-04-206-040-0000 20-03-308-011-0000 20-03-318-009-0000 20-03-318-008-0000 20-03-418-008-0000 20-03-418-008-0000 20-03-418-008-0000 20-03-419-018-0000 20-03-419-018-0000 20-03-419-018-0000 20-03-421-016-0000 20-03-421-016-0000 20-03-421-016-0000 20-16-205-033-0000 20-16-206-035-0000 20-16-207-038-0000 20-16-207-038-0000 20-16-207-038-0000 20-16-207-038-0000 20-16-207-038-0000 20-16-207-038-0000 20-16-207-038-0000 20-16-207-038-0000 20-16-207-038-0000 20-10-307-0000 20-03-400-025-0000 17-34-309-049-0000 20-03-400-025-0000 20-10-116-016-0000 20-10-116-016-0000 20-09-410-025-0000 20-09-410-025-0000 20-09-416-003-0000 20-09-416-003-0000 20-10-310-031-00000 20-10-310-030-00000 20-10-311-031-00000 20-10-311-020-00000 | 4516 S CALUMET AVE 4218 S PRAIRIE AVE 4218 S PRAIRIE AVE 4393 S DEARBORN ST 4215 S PRINCETON AVE 4228 S CALUMET AVE 4241 S MICHIGAN AVE 4421 S MICHIGAN AVE 4525 S WABASH AVE 621 E 45TH ST 424 E 47TH ST 4108 S CALUMET AVE 4250 S WABASH AVE 5108 S PRINCETON AVE 5108 S PRINCETON AVE 5108 S PRINCETON AVE 5528 S PRINCETON AVE 5547 S WENTWORTH AVE 5548 S PERRY AVE 5548 S LAFAVETTE AVE 5647 S WENTWORTH AVE 5548 S LAFAVETTE AVE 5647 S LAFAVETTE AVE 5148 S PRINCETON AVE 4728 S PRINCETON AVE 4728 S PRINCETON AVE 5145 S PRINCETON AVE 5145 S PRINCETON AVE 5340 S S PRINCETON AVE 5340 S S PRINCETON AVE 53414 S INDIANA AVE 53416 S PRAIRIE AVE | Owned by City | RM-5 RM-5 RM-5 RM-5 RM-5 RM-5 RM-5 RM-5 | 3 GRAND BOULEVARD 3 FULLER PARK 4 FULLER PARK 5 ENGLEWOOD 5 WASHINGTON PARK 5 WASHINGTON PARK 6 WASHINGTON PARK 7 WASHINGTON PARK 8 WASHINGTON PARK 9 WASHINGTON PARK 9 WASHINGTON PARK 10 WASHINGTON PARK 11 WASHINGTON PARK 11 WASHINGTON PARK 12 WASHINGTON PARK 13 FULLER PARK 14 FULLER PARK 15 FULLER PARK 15 FULLER PARK 16 FULLER PARK 17 FULLER PARK 17 FULLER PARK 18 WASHINGTON PARK 28 WASHINGTON PARK 30 WASHINGTON PARK 31 WASHINGTON PARK | Partially Verified Unverified - Verified - Verified - Verified - Unverified - | 4/2/2004 |
| 20-03-316-019-0000 20-03-121-025-0000 20-03-121-025-0000 20-04-206-040-0000 20-04-222-018-0000 20-03-308-011-0000 20-03-313-009-0000 20-03-313-009-0000 20-03-318-008-0000 20-03-418-008-0000 20-03-418-008-0000 20-03-418-018-0000 20-09-419-018-0000 20-09-419-018-0000 20-09-419-018-0000 20-09-202-027-0000 20-16-204-029-0000 20-16-206-055-0000 20-16-207-034-0000 20-16-207-034-0000 20-16-207-034-0000 20-16-207-034-0000 20-16-207-038-0000 20-16-207-038-0000 20-16-207-038-0000 20-16-207-038-0000 20-16-207-038-0000 20-16-207-038-0000 20-16-207-038-0000 20-16-207-038-0000 20-16-207-038-0000 20-16-207-038-0000 20-16-207-038-0000 20-16-207-038-0000 20-16-207-038-0000 20-16-207-038-0000 20-16-207-038-0000 20-16-207-038-0000 20-16-207-038-0000 20-09-401-038-038-0000 20-09-401-038-038-0000 20-09-410-038-0000 20-09-410-035-030-0000 20-09-416-003-0000 20-10-310-031-0000 20-10-310-031-0000 20-10-310-031-0000 20-10-113-020-0000 | 4516 S CALUMET AVE 4218 5 PRAIRIE AVE 4643 S CALUMET AVE 3935 S DEARBORN ST 4215 5 PRINCETON AVE 4228 S CALUMET AVE 4241 S MICHIGAN AVE 4421 S MICHIGAN AVE 44525 S WABASH AVE 621 E 45TH ST 424 E 47TH ST 4108 S CALUMET AVE 4250 S WABASH AVE 5108 S PRINCETON AVE 5310 S LA SALLE ST 424 E 46TH PL 4755 S PRINCETON AVE 5647 S WENTWORTH AVE 5548 S PERRY AVE 5548 S LAFAYETTE AVE 5546 S LAFAYETTE AVE 5647 S LAFAYETTE AVE 1651 S LAFAYETTE AVE 1651 S LAFAYETTE AVE 1621 S LAFAYETTE AVE 1621 S LAFAYETTE AVE 1627 S LAFAYETTE AVE 1628 S LAFAYETTE AVE 1627 S LAFAYETTE AVE 1628 S LAFAYETTE AVE 1628 S LAFAYETTE AVE 1629 S LAFAYETTE AVE 1630 S S RINCETON AVE 49575 S PRAIRIE AVE 1630 S S RINCETON AVE 5309 S S HINLEDS AVE 5309 S S HINLEDS AVE 5308 S INDIANA AVE 5414 S INDIANA AVE 5414 S INDIANA AVE 5414 S INDIANA AVE | Owned by City | RM-5 RM-5 RM-5 RM-5 RM-5 PD 1143 RS-3 RM-5 RM-5 RM-5 RM-5 RM-5 RM-5 RM-5 RM-5 | 3 GRAND BOULEVARD 4 GRAND BOULEVARD 5 FULLER PARK 5 FULLER PARK 6 FULLER PARK 7 WASHINGTON PARK 7 WASHINGTON PARK 8 WASHINGTON PARK 9 WASHINGTON PARK 9 WASHINGTON PARK 10 WASHINGTON PARK 11 WASHINGTON PARK 12 WASHINGTON PARK 13 WASHINGTON PARK 14 WASHINGTON PARK 15 PULLER PARK 16 FULLER PARK 17 FULLER PARK 18 WASHINGTON PARK | Partially Verified Unverified - Verified - Verified - Unverified - Unv | 4/2/2004 |
| 20-03-316-019-0000 20-03-121-025-0000 20-03-123-010-0000 20-04-206-040-0000 20-04-226-018-0000 20-03-122-036-0000 20-03-308-011-0000 20-03-318-009-0000 20-03-418-008-0000 20-03-418-008-0000 20-03-418-038-0000 20-03-118-034-0000 20-03-118-034-0000 20-03-118-034-0000 20-03-118-034-0000 20-03-12-018-0000 20-03-12-018-0000 20-03-421-016-0000 20-03-421-016-0000 20-16-205-033-0000 20-16-205-033-0000 20-16-205-033-0000 20-16-207-038-0000 20-16-207-038-0000 20-16-207-038-0000 20-16-207-038-0000 20-13-34-303-017-0000 20-03-407-023-0000 20-03-407-039-0000 20-03-400-050-0000 20-03-400-050-0000 20-03-400-050-0000 20-03-400-050-0000 20-03-400-050-0000 20-03-400-050-0000 20-03-400-050-0000 20-03-10-050-0000 20-03-11-0050-0000 20-03-11-0050-0000 20-03-11-0050-0000 20-01-011-013-00000 20-10-311-020-0000 20-01-131-020-0000 20-01-131-020-0000 20-01-131-00000000 20-01-131-00000000 | 4516 S CALUMET AVE 4218 S PRAIRIE AVE 4218 S PRAIRIE AVE 4043 S CALUMET AVE 4043 S CALUMET AVE 4228 S CALUMET AVE 42215 S PRINCETON AVE 4228 S CALUMET AVE 4441 S MICHIGAN AVE 4525 S WABASH AVE 621 E 45TH ST 424 E 47TH ST 420 S CALUMET AVE 4250 S WABASH AVE 5108 S PRINCETON AVE 5108 S PRINCETON AVE 5310 S LA SALLE ST 424 E 46TH PL 4755 S PRINCETON AVE 5547 S WENTWORTH AVE 5548 S PERRY AVE 5548 S PERRY AVE 5548 S LAFAYETTE AVE 5641 S LAFAYETTE AVE 5631 S LAFAYETTE AVE 5632 S LAFAYETTE AVE 5631 S LAFAYETTE AVE 5631 S LAFAYETTE AVE 5631 S LAFAYETTE AVE 5632 S LAFAYETTE AVE 5631 S LAFAYETTE AVE 5635 S LAFAYETTE AVE 5631 S LAFAYETTE AVE 5632 S LAFAYETTE AVE 5635 S S SHIELDS AVE 5105 S S RAIRIE AVE 5105 S PRAIRIE AVE 5306 S INDIANA AVE 5316 S PRAIRIE AVE 5316 S PRAIRIE AVE | Owned by City | RM-5 RM-5 RM-5 RM-5 RM-5 RM-5 RM-5 RM-5 | 3 GRAND BOULEVARD 3 FULLER PARK 4 FULLER PARK 5 FULLER PARK 6 WASHINGTON PARK 7 WASHINGTON PARK 7 WASHINGTON PARK 8 WASHINGTON PARK 9 WASHINGTON PARK 9 WASHINGTON PARK 10 WASHINGTON PARK 10 WASHINGTON PARK 10 WASHINGTON PARK 11 WASHINGTON PARK 12 WASHINGTON PARK 13 WASHINGTON PARK 14 WASHINGTON PARK 15 WASHINGTON PARK 16 GRAND BOULEVARD 17 GRAND BOULEVARD 18 GRAND BOULE | Partially Verified Unverified - Verified - Verified - Verified - Unverified - Unver | 4/2/2004 |
| 20-03-316-019-0000 20-03-121-025-0000 20-03-121-025-0000 20-04-206-040-0000 20-04-206-040-0000 20-03-308-011-0000 20-03-318-009-0000 20-03-318-008-0000 20-03-318-008-0000 20-03-418-008-0000 20-03-418-008-0000 20-03-416-013-0000 20-03-419-018-03000 20-03-419-018-03000 20-03-419-018-03000 20-03-421-016-0000 20-09-202-027-0000 20-16-206-035-0000 20-16-206-035-0000 20-16-207-038-0000 20-16-207-038-0000 20-16-207-038-0000 20-16-207-038-0000 20-16-207-038-0000 20-16-207-038-0000 20-16-207-038-0000 20-16-207-038-0000 20-10-310-035-035-0000 20-09-402-009-0000 20-10-310-031-0000 20-09-410-025-0000 20-09-410-025-0000 20-10-310-031-0000 20-10-310-031-0000 20-10-310-031-0000 20-10-311-020-0000 20-10-111-007-0000 20-10-111-007-0000 20-09-111-007-0000 20-09-111-1007-00000 20-09-111-1007-00000 20-09-111-1007-00000 20-10-111-007-00000 | 4516 S CALUMET AVE 4218 S PRAIRIE AVE 4218 S PRAIRIE AVE 4393 S DEARBORN ST 4215 S PRINCETON AVE 4228 S CALUMET AVE 4241 S MICHIGAN AVE 4228 S CALUMET AVE 4441 S MICHIGAN AVE 4525 S WABASH AVE 621 E 45TH ST 424 E 47TH ST 4108 S CALUMET AVE 4250 S WABASH AVE 5108 S PRINCETON AVE 5108 S PRINCETON AVE 5310 S LA SALLE ST 424 E 46TH PL 4755 S PRINCETON AVE 5547 S WENTWORTH AVE 5548 S PERRY AVE 5548 S LAFAVETTE AVE 5647 S WENTWORTH AVE 5647 S LAFAVETTE AVE 5148 S PRINCETON AVE 472 S GATH PL 4738 S PRINCETON AVE 4957 S PRAIRIE AVE 5145 S PRINCETON AVE 5145 S PRINCETON AVE 5358 S PRINCETON AVE 5368 | Owned by City | RM-5 RM-5 RM-5 RM-5 RM-5 RM-5 RM-5 RM-5 | 3 GRAND BOULEVARD 3 FULLER PARK 4 FULLER PARK 5 ENGLEWOOD 5 WASHINGTON PARK 5 WASHINGTON PARK 6 WASHINGTON PARK 7 WASHINGTON PARK 8 WASHINGTON PARK 9 WASHINGTON PARK 9 WASHINGTON PARK 10 WASHINGTON PARK 11 WASHINGTON PARK 11 WASHINGTON PARK 12 WASHINGTON PARK 13 FULLER PARK 14 FULLER PARK 15 FULLER PARK 15 FULLER PARK 16 FULLER PARK 17 FULLER PARK 17 FULLER PARK 18 WASHINGTON PARK 18 WASHINGTON PARK 19 WASHINGTON PARK 19 FULLER PARK 19 FULLER PARK 19 FULLER PARK 10 WASHINGTON PARK | Partially Verified Unverified - Verified - Verified - Verified - Unverified - Unver | 4/2/2004 |
| 20-03-316-019-0000 20-03-121-025-0000 20-03-121-025-0000 20-04-206-040-0000 20-04-222-018-0000 20-03-308-011-0000 20-03-313-009-0000 20-03-313-009-0000 20-03-318-038-0000 20-03-418-008-0000 20-03-418-008-0000 20-03-418-008-0000 20-09-419-018-0000 20-09-419-018-0000 20-09-419-018-0000 20-09-202-027-0000 20-16-204-029-0000 20-16-204-029-0000 20-16-206-055-0000 20-16-207-034-0000 20-16-207-034-0000 20-16-207-034-0000 20-16-207-038-0000 20-16-207-038-0000 20-16-207-038-0000 20-16-207-038-0000 20-16-207-038-0000 20-16-207-038-0000 20-16-207-038-0000 20-16-207-038-0000 20-16-207-038-0000 20-16-207-038-0000 20-16-207-038-0000 20-16-207-038-0000 20-16-207-038-0000 20-16-207-038-0000 20-16-207-038-0000 20-16-207-038-0000 20-03-407-023-0000 20-03-407-023-0000 20-03-407-023-0000 20-09-410-035-035-0000 20-09-416-035-0000 20-09-416-003-0000 20-10-310-031-0000 20-10-310-031-0000 20-10-311-020-0000 20-09-111-020-0000 20-09-111-007-0000 20-09-416-049-0000 | 4516 S CALUMET AVE 4218 5 PRAIRIE AVE 4633 S CALUMET AVE 3935 S DEARBORN ST 4215 5 PRINCETON AVE 4228 S CALUMET AVE 4241 S MCHIGAN AVE 4421 S MCHIGAN AVE 44525 S WABASH AVE 621 E 45TH ST 42 E 4 ATTH ST 4108 S CALUMET AVE 5108 5 PRINCETON AVE 5310 S LA SALLE ST 424 E 46TH PL 4755 5 PRINCETON AVE 5310 S LA SALLE ST 424 E 46TH PL 4755 5 PRINCETON AVE 5548 5 PRRY AVE 5548 S LAFAYETTE AVE 5548 S LAFAYETTE AVE 5546 S LAFAYETTE AVE 5647 S LAFAYETTE AVE 162 S LAFAYETTE AVE 162 S LAFAYETTE AVE 163 S LAFAYETTE AVE 164 S LAFAYETTE AVE 165 S LAFAYETTE AVE 165 S S LAFAYETTE AVE 162 S CALUMET AVE 178 S PRRINCETON AVE 4957 S PRAIRIE AVE 5145 S PRINCETON AVE 5309 S S HINLOST ON AVE 5316 S PRAIRIE AVE | Owned by City | RM-5 RM-5 RM-5 RM-5 RM-5 PD 1143 RS-3 RM-5 RM-5 RM-5 RM-5 RM-5 RM-5 RM-5 RM-5 | 3 GRAND BOULEVARD 4 GRAND BOULEVARD 5 FULLER PARK 5 FULLER PARK 6 FULLER PARK 7 WASHINGTON PARK 7 WASHINGTON PARK 7 WASHINGTON PARK 8 WASHINGTON PARK 9 WASHINGTON PARK 9 WASHINGTON PARK 10 WASHINGTON PARK 11 WASHINGTON PARK 11 WASHINGTON PARK 12 WASHINGTON PARK 13 WASHINGTON PARK 14 FULLER PARK 15 FULLER PARK 16 FULLER PARK 17 FULLER PARK 18 WASHINGTON PARK 18 WASHINGTON PARK 18 WASHINGTON PARK 18 WASHINGTON PARK 18 FULLER PARK 18 FULLER PARK 18 WASHINGTON PARK 28 WASHINGTON PARK 30 WASHINGTON PARK 31 WASHINGTON PARK 31 WASHINGTON PARK 32 WASHINGTON PARK 33 WASHINGTON PARK 34 WASHINGTON PARK 35 WASHINGTON PARK 35 FULLER PARK 36 GRAND BOULEVARD 37 FULLER PARK 37 FULLER PARK 38 GRAND BOULEVARD 39 FULLER PARK 39 FULLER PARK 30 FULLER PARK 30 FULLER PARK 31 FULLER PARK | Partially Verified Unverified - Verified - Unverified - U | 4/2/2004 |
| 20-03-316-019-0000 20-03-121-025-0000 20-03-123-010-0000 20-04-206-040-0000 20-04-226-018-0000 20-03-308-011-0000 20-03-318-009-0000 20-03-318-008-0000 20-03-418-008-0000 20-03-418-008-0000 20-03-418-008-0000 20-03-418-018-0000 20-03-418-018-0000 20-03-418-018-0000 20-03-418-018-0000 20-03-421-016-0000 20-03-421-016-0000 20-03-421-016-0000 20-03-421-016-0000 20-16-205-033-0000 20-16-205-033-0000 20-16-207-038-0000 20-16-207-038-0000 20-16-207-038-0000 20-16-207-038-0000 20-16-207-038-0000 20-13-34-303-017-0000 20-03-407-023-0000 21-34-306-016-0000 21-34-306-016-0000 21-34-306-016-0000 20-03-407-035-0000 20-03-407-035-0000 20-03-407-035-0000 20-03-407-035-0000 20-03-407-035-0000 20-03-10-035-0000 20-03-10-035-0000 20-03-11-035-0000 20-03-11-035-0000 20-03-11-035-0000 20-03-11-035-0000 20-03-11-035-0000 20-03-11-035-0000 20-03-11-035-0000 20-03-11-035-0000 20-03-11-035-0000 20-03-11-035-0000 20-03-11-035-0000 20-10-111-035-0000 20-10-111-035-0000 | 4516 S CALUMET AVE 4218 S PRAIRIE AVE 4218 S PRAIRIE AVE 4393 S DEARBORN ST 4215 S PRINCETON AVE 4228 S CALUMET AVE 4441 S MICHIGAN AVE 4525 S WABASH AVE 621 E 45TH ST 424 E 47TH ST 420 S CALUMET AVE 4250 S WABASH AVE 5108 S PRINCETON AVE 5310 S LA SALLE ST 424 E 46TH PL 4755 S PRINCETON AVE 5547 S WENTWORTH AVE 5548 S PERRY AVE 5548 S LAFAYETTE AVE 5641 S LAFAYETTE AVE 5641 S LAFAYETTE AVE 5641 S LAFAYETTE AVE 5631 S LAFAYETTE AVE 5647 S LAFAYETTE AVE 5647 S LAFAYETTE AVE 5648 S LAFAYETTE AVE 5647 S LAFAYETTE AVE 5648 S LAFAYETTE AVE 5647 S LAFAYETTE AVE 5648 S LAFAYETTE AVE 5649 S LAFAYETTE AVE 5647 S LAFAYETTE AVE 5648 S LAFAYETTE AVE 5657 S LAFAYETTE AVE 5658 S LAFAYETTE AVE 5659 S LAFAYETTE AVE 5651 S LAFAYETTE AVE 5651 S LAFAYETTE AVE 5652 S CALUMET AVE 5162 S CALUMET AVE 5308 S INDIANA AVE 5308 S INDIANA AVE 5308 S INDIANA AVE 5316 S PRAIRIE AVE 5308 S INDIANA AVE 5316 S PRAIRIE AVE 5306 S PRAIRIE AVE 5316 S PRAIRIE AVE 5316 S PRAIRIE AVE 5316 S PRAIRIE AVE 5316 S PRAIRIE AVE | Owned by City | RM-5 RM-5 RM-5 RM-5 RM-5 RM-5 RM-5 RM-5 | 3 GRAND BOULEVARD 3 FULLER PARK 4 FULLER PARK 5 FULLER PARK 6 WASHINGTON PARK 7 WASHINGTON PARK 7 WASHINGTON PARK 8 WASHINGTON PARK 9 WASHINGTON PARK 9 WASHINGTON PARK 10 WASHINGTON PARK 11 WASHINGTON PARK 12 WASHINGTON PARK 13 WASHINGTON PARK 14 WASHINGTON PARK 15 WASHINGTON PARK 16 GRAND BOULEVARD 17 GRAND BOULEVARD 18 GRAND BOULEVARD 18 GRAND BOULEVARD 19 ULLER PARK 18 FULLER PARK 18 FULLER PARK 18 FULLER PARK 18 FULLER PARK 18 WASHINGTON PARK 18 WASHINGTON PARK 18 GRAND BOULEVARD 18 FULLER PARK 18 FULLER PARK 18 GRAND BOULEVARD 18 GR | Partially Verified Unverified - Verified - Verified - Unverified - Unv | 4/2/2004 |
| 20-03-316-019-0000 20-03-121-025-0000 20-03-123-010-0000 20-04-206-040-0000 20-04-206-040-0000 20-03-308-011-0000 20-03-318-009-0000 20-03-318-008-0000 20-03-318-008-0000 20-03-418-008-0000 20-03-418-008-0000 20-03-416-013-0000 20-03-419-018-0000 20-03-419-018-0000 20-03-421-016-0000 20-09-202-027-0000 20-16-205-033-0000 20-16-205-033-0000 20-16-206-035-0000 20-16-207-038-0000 20-16-207-038-0000 20-16-207-038-0000 20-16-207-038-0000 20-16-207-038-0000 20-16-207-038-0000 20-16-207-038-0000 20-16-207-038-0000 20-16-207-038-0000 20-16-207-038-0000 20-16-207-038-0000 20-03-400-025-0000 17-34-309-049-0000 20-03-400-025-0000 20-03-400-025-0000 20-10-116-016-0000 20-10-116-016-0000 20-10-310-035-0000 20-09-410-003-0000 20-10-311-020-0000 20-10-111-007-0000 20-09-416-003-0000 20-10-111-007-0000 20-09-416-009-0000 20-09-416-009-0000 20-09-416-009-0000 20-09-416-009-0000 20-09-416-009-0000 20-09-416-009-0000 20-09-416-009-0000 20-09-416-009-0000 20-09-416-009-0000 20-09-416-009-0000 20-09-416-009-0000 20-09-416-009-0000 20-09-418-009-0000 20-09-418-009-0000 20-09-418-009-0000 20-09-418-009-0000 20-09-418-009-0000 20-09-418-009-0000 20-09-418-009-0000 20-09-418-009-0000 20-09-418-009-0000 20-09-418-009-0000 | 4516 S CALUMET AVE 4218 S PRAIRIE AVE 4218 S PRAIRIE AVE 4393 S DEARBORN ST 4215 S PRINCETON AVE 4228 S CALUMET AVE 4241 S MICHIGAN AVE 4228 S CALUMET AVE 4441 S MICHIGAN AVE 4525 S WABASH AVE 621 E 45TH ST 424 E 47TH ST 4108 S CALUMET AVE 4250 S WABASH AVE 5108 S PRINCETON AVE 5310 S LA SALLE ST 424 E 45TH PL 4755 S PRINCETON AVE 5310 S LA SALLE ST 424 E 45TH PL 4755 S PRINCETON AVE 5547 S WENTWORTH AVE 5548 S PERRY AVE 5548 S LAFAVETTE AVE 5647 S WENTWORTH AVE 5548 S LAFAVETTE AVE 5647 S LAFAVETTE AVE 5647 S LAFAVETTE AVE 5647 S LAFAVETTE AVE 5647 S LAFAVETTE AVE 12 E 36TH PL 431 E 44TH ST 4312 S VERNON AVE 17 E 36TH PL 4361 S INDIANA AVE 17 W 43RD PL 4738 S PRINCETON AVE 4957 S PRAIRIE AVE 5145 S PRINCETON AVE 5145 S PRINCETON AVE 5145 S PRINCETON AVE 5308 S SHIELDS AVE 5308 S INDIANA AVE 5414 S INDIANA AVE 5414 S INDIANA AVE 5414 S INDIANA AVE 5414 S INDIANA AVE 5348 S PRAIRIE AVE 4906 S MICHIGAN AVE 5348 S PRAIRIE AVE | Owned by City | RM-5 RM-5 RM-5 RM-5 RM-5 RM-5 RM-5 RM-5 | 3 GRAND BOULEVARD 3 FULLER PARK 4 FULLER PARK 5 ENGLEWOOD 5 WASHINGTON PARK 5 WASHINGTON PARK 6 WASHINGTON PARK 7 WASHINGTON PARK 8 WASHINGTON PARK 9 WASHINGTON PARK 9 WASHINGTON PARK 10 FULLER PARK 10 FULLER PARK 10 FULLER PARK 10 FULLER PARK 10 WASHINGTON PARK 11 WASHINGTON PARK 12 WASHINGTON PARK 13 FULLER PARK 14 FULLER PARK 15 FULLER PARK 15 FULLER PARK 16 FULLER PARK 17 FULLER PARK 17 FULLER PARK 18 | Partially Verified Unverified - Verified - Verified - Unverified - Unv | 4/2/2004 |
| 20-03-316-019-0000 20-03-121-025-0000 20-03-123-010-0000 20-04-226-040-0000 20-04-226-040-0000 20-03-308-011-0000 20-03-308-011-0000 20-03-318-009-0000 20-03-418-008-0000 20-03-418-008-0000 20-03-418-03-0000 20-03-118-034-0000 20-03-118-034-0000 20-03-118-034-0000 20-03-121-018-0000 20-03-121-018-0000 20-03-202-027-0000 20-16-205-033-0000 20-16-205-033-0000 20-16-207-038-0000 20-16-207-038-0000 20-16-207-038-0000 20-16-207-038-0000 20-16-207-038-0000 20-16-207-038-0000 20-16-207-038-0000 20-16-207-038-0000 20-16-207-038-0000 20-16-207-038-0000 20-16-207-038-0000 20-16-207-038-0000 20-16-207-038-0000 20-16-207-038-0000 20-16-207-038-0000 20-16-207-038-0000 20-03-407-023-0000 20-03-407-023-0000 20-03-407-038-0000 20-03-407-038-0000 20-03-407-038-0000 20-03-407-038-0000 20-03-407-038-0000 20-03-407-038-0000 20-03-407-038-0000 20-03-407-038-0000 20-03-407-038-0000 20-03-407-038-0000 20-03-407-038-0000 20-03-408-0000 20-03-408-0000 20-03-408-0000 20-03-408-0000 20-03-418-003-00000 20-03-418-003-00000 20-03-418-003-00000 20-03-418-003-00000 20-03-418-003-00000 20-03-418-003-00000 20-03-418-003-00000 20-03-418-003-00000 20-03-418-003-00000 20-03-418-003-00000 20-03-418-003-00000 20-03-418-003-00000 20-03-418-003-00000 20-03-418-003-00000 20-03-418-003-00000 20-03-418-003-00000 20-03-418-003-00000 20-03-418-003-00000 20-03-418-003-00000 20-03-418-003-00000 20-03-418-003-00000 20-03-418-003-00000 20-03-418-003-00000 20-03-418-003-00000 20-03-418-003-00000 20-03-418-003-00000 20-03-418-003-00000 20-03-418-003-00000 20-03-418-003-00000 20-03-418-003-00000 20-03-418-003-00000 20-03-418-003-00000 20-03-418-003-00000 20-03-418-003-00000 20-03-418-003-00000 20-03-418-003-00000 20-03-418-003-00000 20-03-418-003-00000 20-03-418-003-00000 20-03-418-003-00000 20-03-418-003-0000000 20-03-418-003-00000 20-03-418-003-00000 20-03-418-003-00000 20-03-418-003-00000 20-03-418-003-00000 20-03-418-003-00000 20-03-418-003-00000 20-03-418-003-000000000000000000000000000000000 | 4516 S CALUMET AVE 4218 S PRAIRIE AVE 4218 S PRAIRIE AVE 4393 S DEARBORN ST 4215 S PRINCETON AVE 4228 S CALUMET AVE 4241 S MICHIGAN AVE 4228 S CALUMET AVE 4441 S MICHIGAN AVE 4228 S CALUMET AVE 4441 S MICHIGAN AVE 4251 S WABASH AVE 621 E 45TH ST 424 E 47TH ST 420 S WABASH AVE 5108 S PRINCETON AVE 5310 S LA SALLE ST 424 E 46TH PL 4755 S PRINCETON AVE 5548 S PERRY AVE 5548 S PERRY AVE 5548 S LAFAYETTE AVE 5548 S LAFAYETTE AVE 5631 S LAFAYETTE AVE 5631 S LAFAYETTE AVE 5631 S LAFAYETTE AVE 5631 S LAFAYETTE AVE 5647 S LAFAYETTE AVE 5631 S LAFAYETTE AVE 5631 S LAFAYETTE AVE 5632 S LAFAYETTE AVE 5631 S LAFAYETTE AVE 5631 S LAFAYETTE AVE 5632 S LAFAYETTE AVE 5635 S LAFAYETTE AVE 5636 S LAFAYETTE AVE 5631 S LAFAYETTE AVE 5632 S CALUMET AVE 5163 S CALUMET AVE 5163 S CALUMET AVE 5145 S PRINCETON AVE 5309 S SHIELDS AVE 5308 S INDIANA AVE 5414 S INDIANA AVE 5414 S INDIANA AVE 5316 S PRAIRIE AVE 5403 S PRINCETON AVE 5336 S PRAIRIE AVE 5336 S PRAIRIE AVE 5336 S PRAIRIE AVE 5336 S PRAIRIE AVE 5336 S PRINCETON AVE 5333 S PRINCETON AVE 5333 S PRINCETON AVE 5033 S PRINCETON AVE | Owned by City Ow | RM-5 RM-5 RM-5 RM-5 RM-5 RM-5 PD 1143 RS-3 RM-5 RM-5 RM-5 RM-5 RM-5 RM-5 RM-5 RM-5 | 3 GRAND BOULEVARD 4 GRAND BOULEVARD 5 GRAND BOULEVARD 5 FULLER PARK 5 FULLER PARK 6 ENGLEWOOD 7 WASHINGTON PARK 7 WASHINGTON PARK 8 WASHINGTON PARK 9 WASHINGTON PARK 9 WASHINGTON PARK 10 WASHINGTON PARK 11 WASHINGTON PARK 12 WASHINGTON PARK 13 FULLER PARK 14 FULLER PARK 15 FULLER PARK 15 FULLER PARK 16 WASHINGTON PARK 17 WASHINGTON PARK 18 WASHINGTON PARK 18 WASHINGTON PARK 19 WASHINGTON PARK 19 WASHINGTON PARK 19 WASHINGTON PARK 20 WASHINGTON PARK 3 WASHINGTON PARK 3 GRAND BOULEVARD 3 FULLER PARK 4 FULLER PARK 5 FULLER PARK 5 FULLER PARK 6 GRAND BOULEVARD 7 FULLER PARK 7 FULLER PA | Partially Verified Unverified - | 4/2/2004 |
| 20-03-316-019-0000 20-03-121-025-0000 20-03-121-025-0000 20-04-206-040-0000 20-04-206-040-0000 20-03-122-036-0000 20-03-308-011-0000 20-03-318-009-0000 20-03-318-008-0000 20-03-422-018-0000 20-03-422-018-0000 20-03-118-038-0000 20-03-118-038-0000 20-03-118-038-0000 20-03-12-018-0000 20-03-12-018-0000 20-03-202-027-0000 20-16-205-033-0000 20-16-205-033-0000 20-16-205-033-0000 20-16-207-038-0000 20-16-207-038-0000 20-16-207-038-0000 20-16-207-038-0000 20-13-34-303-017-0000 20-03-407-023-0000 21-33-306-016-0000 21-33-306-016-0000 20-03-401-016-0000 20-03-401-016-0000 20-03-401-016-00000 20-03-401-016-00000 20-03-401-016-00000 20-03-401-016-00000 20-03-401-016-00000 20-03-401-016-00000 20-03-401-016-00000 20-03-401-016-00000 20-03-401-010-010-010-010-010-010-010-010-010 | 4516 S CALUMET AVE 4218 S PRAIRIE AVE 4218 S PRAIRIE AVE 4393 S DEARBORN ST 4215 S PRINCETON AVE 4228 S CALUMET AVE 4441 S MICHIGAN AVE 4525 S WABASH AVE 6512 E 45TH ST 424 E 47TH ST 426 E 47TH ST 427 E 47TH ST 428 S CALUMET AVE 4550 S WABASH AVE 5108 S PRINCETON AVE 5108 S PRINCETON AVE 5108 S PRINCETON AVE 557 S LAFAVETTE AVE 558 S LAFAVETTE AVE 558 S LAFAVETTE AVE 5613 S LAFAVETTE AVE 5613 S LAFAVETTE AVE 5613 S LAFAVETTE AVE 5613 S LAFAVETTE AVE 5614 S LAFAVETTE AVE 5615 S LAFAVETTE AVE 5616 S INDIANA AVE 5116 S PRAIRIE AVE 5105 S PRAIRIE AVE 5306 S PRAIRIE AVE 5306 S PRAIRIE AVE 5308 S PRINCETON AVE 5331 S PRAIRIE AVE 5331 S PRAIRIE AVE 5331 S PRAIRIE AVE 5331 S PRAIRIE AVE | Owned by City | RM-5 RM-5 RM-5 RM-5 RM-5 RM-5 RM-5 RM-5 | 3 GRAND BOULEVARD 3 FULLER PARK 4 FULLER PARK 5 FULLER PARK 6 WASHINGTON PARK 7 WASHINGTON PARK 8 WASHINGTON PARK 9 WASHINGTON PARK 9 WASHINGTON PARK 10 WASHINGTON PARK 10 WASHINGTON PARK 10 WASHINGTON PARK 10 WASHINGTON PARK 11 WASHINGTON PARK 12 WASHINGTON PARK 13 WASHINGTON PARK 14 WASHINGTON PARK 15 WASHINGTON PARK 16 GRAND BOULEVARD 17 GRAND BOULEVARD 18 GRAND BOULEVARD 19 WASHINGTON PARK 18 FULLER PARK 18 FULLER PARK 18 FULLER PARK 18 FULLER PARK 19 FULLER PARK 19 FULLER PARK 20 WASHINGTON PARK 3 WASHINGTON PARK 3 WASHINGTON PARK 3 WASHINGTON PARK 4 WASHINGTON PARK 5 FULLER PARK 5 FULLER PARK 6 GRAND BOULEVARD 7 GRAND BOULEVARD | Partially Verified Unverified - Partially Verified - Verified - Verified - Unverified - Unverifi | 4/2/2004 |
| 20-03-316-019-0000 20-03-121-025-0000 20-03-121-025-0000 20-04-206-040-0000 20-04-226-018-0000 20-03-308-011-0000 20-03-318-009-0000 20-03-318-008-0000 20-03-318-008-0000 20-03-418-008-0000 20-03-418-008-0000 20-03-416-013-0000 20-09-419-018-0000 20-09-419-018-0000 20-09-419-018-0000 20-09-202-027-0000 20-16-204-029-0000 20-16-206-055-0000 20-16-206-055-0000 20-16-207-042-0000 20-16-207-042-0000 20-16-207-042-0000 17-34-303-017-0000 20-03-4007-023-0000 17-34-309-049-0000 17-34-309-049-0000 20-10-116-016-0000 20-10-105-050000 20-10-116-016-0000 20-10-116-016-0000 20-10-116-016-0000 20-10-116-016-0000 20-10-116-016-0000 20-10-116-016-0000 20-10-116-016-0000 20-10-116-016-0000 20-10-116-016-0000 20-10-116-016-0000 20-10-116-016-0000 20-10-116-016-0000 20-10-111-007-0000 20-10-110-007-00000 20-10-111-007-00000 20-10-111-007-00000 20-09-211-009-00000 20-09-211-009-00000 20-09-211-009-00000 20-09-211-009-00000 20-09-211-009-00000 20-09-211-009-00000 20-09-211-009-00000 20-09-211-009-00000 20-09-211-009-00000 20-09-211-000000000000000000000000000000 | 4516 S CALUMET AVE 4218 S PRAIRIE AVE 4218 S PRAIRIE AVE 4393 S DEARBORN ST 4215 S PRINCETON AVE 4228 S CALUMET AVE 4241 S MICHIGAN AVE 4228 S CALUMET AVE 4441 S MICHIGAN AVE 4525 S WABASH AVE 621 E 45TH ST 424 E 47TH ST 4108 S CALUMET AVE 4250 S WABASH AVE 5108 S PRINCETON AVE 5310 S LA SALLE ST 424 E 45TH PL 4755 S PRINCETON AVE 5310 S LA SALLE ST 424 E 45TH PL 4755 S PRINCETON AVE 5547 S WENTWORTH AVE 5548 S PERRY AVE 5548 S LAFAVETTE AVE 5647 S WENTWORTH AVE 5548 S LAFAVETTE AVE 5647 S LAFAVETTE AVE 12 E 36TH PL 431 E 44TH ST 431 E 44TH ST 432 S VERNON AVE 17 E 36TH PL 4738 S PRINCETON AVE 4957 S PRAIRIE AVE 5145 S PRINCETON AVE 5145 S PRINCETON AVE 5145 S PRINCETON AVE 5348 S PRINCETON AVE | Owned by City | RM-5 RM-5 RM-5 RM-5 RM-5 RM-5 RM-5 RM-5 | 3 GRAND BOULEVARD 4 GRAND BOULEVARD 5 FULLER PARK 5 FULLER PARK 6 FOR STAND FOR | Partially Verified Unverified - | 4/2/2004 |
| 20-03-316-019-0000 20-03-121-025-0000 20-03-123-010-0000 20-04-226-040-0000 20-04-226-018-0000 20-03-222-036-0000 20-03-308-011-0000 20-03-318-009-0000 20-03-418-008-0000 20-03-418-008-0000 20-03-418-03-0000 20-03-118-034-0000 20-03-118-034-0000 20-03-118-034-0000 20-03-120-0000 20-03-120-0000 20-03-120-0000 20-03-120-0000 20-03-120-0000 20-03-120-0000 20-03-120-0000 20-03-120-0000 20-03-120-0000 20-03-120-0000 20-03-120-0000 20-03-120-0000 20-03-120-0000 20-03-120-0000 20-03-120-0000 20-03-120-0000 20-03-120-0000 20-03-120-0000 20-03-120-0000 20-03-120-0000 20-03-120-0000 20-03-120-0000 20-03-120-0000 20-03-120-0000 20-03-120-0000 20-03-120-0000 20-03-120-0000 20-03-120-0000 20-03-120-0000 20-03-120-0000 20-03-120-0000 20-03-120-00000 20-03-120-00000 20-03-120-00000 20-03-120-00000 20-03-120-00000 20-03-120-00000 20-03-120-00000 20-03-120-00000 20-03-120-00000 20-03-120-00000 20-03-120-12-00000 20-10-310-00000 20-10-310-00000 20-10-310-00000 20-10-310-00000 20-10-310-00000 20-10-310-00000 20-10-310-00000 20-10-310-00000 20-10-310-00000 20-10-310-00000 20-10-310-00000 20-10-310-00000 20-10-310-00000 20-10-310-00000 20-10-310-00000 20-10-310-00000 20-10-310-00000 20-10-310-00000 20-10-310-00000 20-10-310-00000 20-10-310-00000 20-10-310-00000 20-10-310-00000 20-10-310-00000 20-10-310-00000 20-10-310-00000 20-10-310-00000 20-10-310-00000 20-10-310-00000 20-10-310-00000 20-10-310-00000 20-10-310-000000 20-10-310-000000 20-10-310-00000000 20-10-310-000000000000000000000000000000 | 4516 S CALUMET AVE 4218 S PRAIRIE AVE 4218 S PRAIRIE AVE 4393 S DEARBORN ST 4215 S PRINCETON AVE 4228 S CALUMET AVE 4241 S MICHIGAN AVE 4228 S CALUMET AVE 4441 S MICHIGAN AVE 4525 S WABASH AVE 621 E 45TH ST 424 E 47TH ST 426 E 47TH ST 427 S WABASH AVE 5108 S PRINCETON AVE 5310 S LA SALLE ST 424 E 46TH PL 4755 S PRINCETON AVE 5547 S WENTWORTH AVE 5548 S PERRY AVE 5547 S WATTE AVE 5547 S LAFAYETTE AVE 5647 S LAFAYETTE AVE 5647 S LAFAYETTE AVE 5651 S LAFAYETTE AVE 5651 S LAFAYETTE AVE 5647 S LAFAYETTE AVE 5648 S LAFAYETTE AVE 5649 S LAFAYETTE AVE 5649 S LAFAYETTE AVE 5649 S LAFAYETTE AVE 5647 S LAFAYETTE AVE 5647 S LAFAYETTE AVE 5648 S LAFAYETTE AVE 5649 S PRAINE AVE 5162 S CALUMET AVE 5145 S PRAINE AVE 5345 S PRAINE TON AVE 5345 S PRAINE AVE 5360 S WABASH AVE 5346 S WABASH AVE 5346 S WABASH AVE 5346 S WABASH AVE 5346 S WABASH AVE 5341 S WABASH AVE | Owned by City | RM-5 RM-5 RM-5 RM-5 RM-5 RM-5 RM-5 RM-5 | 3 GRAND BOULEVARD 4 GRAND BOULEVARD 5 GRAND BOULEVARD 5 FULLER PARK 5 FULLER PARK 6 ENGLEWOOD 7 WASHINGTON PARK 7 WASHINGTON PARK 8 WASHINGTON PARK 9 WASHINGTON PARK 9 WASHINGTON PARK 10 WASHINGTON PARK 11 WASHINGTON PARK 12 WASHINGTON PARK 13 WASHINGTON PARK 14 WASHINGTON PARK 15 WASHINGTON PARK 16 GRAND BOULEVARD 17 WASHINGTON PARK 18 FULLER PARK 18 FULLER PARK 18 FULLER PARK 19 FULLER PARK 20 WASHINGTON PARK 31 WASHINGTON PARK 32 WASHINGTON PARK 33 WASHINGTON PARK 34 WASHINGTON PARK 35 WASHINGTON PARK 36 WASHINGTON PARK 37 WASHINGTON PARK 38 WASHINGTON PARK 39 WASHINGTON PARK 39 WASHINGTON PARK 30 WAS | Partially Verified Unverified - Verified - Verified - Verified - Unverified - Unver | 4/2/2004 |
| 20-03-316-019-0000 20-03-121-025-0000 20-03-121-025-0000 20-04-206-040-0000 20-04-206-040-0000 20-03-22-018-0000 20-03-308-011-0000 20-03-318-009-0000 20-03-318-009-0000 20-03-416-013-0000 20-03-116-013-0000 20-03-116-013-0000 20-03-116-013-0000 20-03-12-018-0000 20-03-22-018-0000 20-03-22-018-0000 20-03-22-018-0000 20-03-22-018-0000 20-16-205-033-0000 20-16-205-033-0000 20-16-207-038-0000 20-16-207-038-0000 20-16-207-038-0000 20-16-207-038-0000 20-16-207-038-0000 20-16-207-038-0000 20-16-207-038-0000 20-16-207-038-0000 20-16-207-038-0000 20-16-207-038-0000 20-16-207-038-0000 20-16-207-038-0000 20-16-207-038-0000 20-16-207-038-0000 20-16-207-038-0000 20-16-207-038-0000 20-03-400-025-0000 20-03-400-025-0000 20-03-400-0000 20-03-400-0000 20-10-310-031-00000 20-10-311-020-0000 20-10-311-020-0000 20-10-311-020-0000 20-10-311-030-0000 20-10-311-012-00000 20-10-312-012-0000 20-10-310-0312-0000 20-10-311-031-00000 20-10-311-031-00000 20-10-311-031-00000 20-10-311-031-00000 20-10-311-031-00000 20-10-311-031-00000 20-10-311-031-00000 20-10-310-031-00000 20-10-310-031-00000 20-10-310-031-00000 20-10-310-031-00000 20-10-310-031-00000 20-10-310-031-00000 20-10-310-031-00000 20-10-310-031-00000 20-10-310-0310-00000 20-10-310-0310-00000 20-10-310-0310-00000 20-10-310-0310-00000 20-10-310-0310-00000 20-10-310-0310-00000 20-10-310-0310-00000 20-10-310-0310-00000 20-10-310-0310-00000 20-10-310-0310-00000 20-10-310-0310-00000 20-10-310-0310-00000 20-10-310-0310-00000 20-10-310-0310-00000 20-10-310-0310-00000 20-10-310-0310-00000 20-10-310-0310-00000 20-10-310-0310-00000 20-10-310-0310-000000 20-10-310-0310-00000 20-10-310-0310-00000 20-10-310-0310-0000000000000000000000000 | 4516 S CALUMET AVE 4218 S PRAIRIE AVE 4218 S PRAIRIE AVE 4393 S DEARBORN ST 4215 S PRINCETON AVE 4228 S CALUMET AVE 4241 S MICHIGAN AVE 4241 S MICHIGAN AVE 4525 S WABASH AVE 621 E 45TH ST 424 E 47TH ST 426 E 47TH ST 427 S PRINCETON AVE 428 S CALUMET AVE 428 S CALUMET AVE 428 S PRINCETON AVE 5310 S LA SALLE ST 424 E 46TH PL 4755 S PRINCETON AVE 5547 S WENTWORTH AVE 5548 S PERRY AVE 5548 S LAFAYETTE AVE 5647 S WENTWORTH AVE 5548 S LAFAYETTE AVE 5647 S LAFAYETTE AVE 5647 S LAFAYETTE AVE 5648 S LAFAYETTE AVE 5647 S LAFAYETTE AVE 5647 S LAFAYETTE AVE 5647 S LAFAYETTE AVE 5647 S LAFAYETTE AVE 5648 S LAFAYETTE AVE 5647 S LAFAYETTE AVE 5647 S LAFAYETTE AVE 5648 S LAFAYETTE AVE 5647 S LAFAYETTE AVE 5657 S LAFAYETTE AVE 5647 S LAFAYETTE AVE 5657 S LAFAYETTE AVE 5658 S LAFAYETTE AVE 5658 S LAFAYETTE AVE 5658 S LAFAYETTE AVE 5658 S LAFAYETTE AVE 5659 S LAFAYETTE AVE 5659 S LAFAYETTE AVE 5162 S CALUMET AVE 5308 S PRINCETON AVE 5308 S INDIANA AVE 5316 S PRAIRIE AVE 5316 S PRAIRIE AVE 5316 S PRAIRIE AVE 5334 S PRINCETON AVE 5335 S PRINCETON AVE 5337 S PRAIRIE AVE 5338 S PRINCETON AVE 5338 S PRINCETON AVE 5338 S PRINCETON AVE 5337 S PRAIRIE AVE 5316 S WABASH AVE 5316 S MICHIGAN AVE | Owned by City Ow | RM-5 RM-5 RM-5 RM-5 RM-5 RM-5 RM-5 RM-5 | 3 GRAND BOULEVARD 3 FULLER PARK 3 FULLER PARK 3 FULLER PARK 3 WASHINGTON PARK 4 WASHINGTON PARK 5 WASHINGTON PARK 5 WASHINGTON PARK 6 GRAND BOULEVARD 7 GRAND BOULEVARD 8 GRAND BOULEVARD 9 GRAND BOULEVARD 9 GRAND BOULEVARD 1 GRAND BOULEVARD 1 GRAND BOULEVARD 1 GRAND BOULEVARD 2 GRAND BOULEVARD 3 WASHINGTON PARK 4 FULLER PARK 5 FULLER PARK 5 FULLER PARK 6 GRAND BOULEVARD 7 GRAND BOULEVARD 7 GRAND BOULEVARD 8 GRAND BOULEVARD 9 GRAND BOULEVARD 9 GRAND BOULEVARD 1 GRAND BOULEVARD 2 GRAND BOULEVARD 3 FULLER PARK 3 GRAND BOULEVARD 4 GRAND BOULEVARD 5 FULLER PARK 6 GRAND BOULEVARD 7 GRAND BOULEVARD 8 GRAND BOULEVARD 9 GRAND | Partially Verified Unverified - Verified - Verified - Verified - Verified - Unverified - Unverif | 4/2/2004 |
| 20-03-316-019-0000 20-03-121-025-0000 20-03-121-025-0000 20-04-206-040-0000 20-04-222-018-0000 20-03-212-036-0000 20-03-308-011-0000 20-03-318-008-0000 20-03-318-008-0000 20-03-418-008-0000 20-03-418-008-0000 20-03-416-013-0000 20-09-419-018-0000 20-09-419-018-0000 20-09-419-018-0000 20-16-206-035-0000 20-16-206-035-0000 20-16-207-038-0000 20-16-207-038-0000 20-16-207-038-0000 20-16-207-038-0000 20-16-207-038-0000 20-16-207-038-0000 20-16-207-038-0000 20-16-207-038-0000 20-16-207-038-0000 20-16-207-038-0000 20-16-207-038-0000 20-16-207-038-0000 20-16-207-038-0000 20-16-207-038-0000 20-16-207-038-0000 20-16-207-038-0000 20-16-207-038-0000 20-16-207-038-0000 20-16-207-038-0000 20-03-400-035-0000 20-03-400-035-0000 20-09-410-035-0000 20-09-410-035-0000 20-09-416-038-0000 20-09-416-038-0000 20-10-310-031-0000 20-09-211-007-0000 20-09-211-007-0000 20-09-211-007-0000 20-09-211-007-0000 20-09-211-007-0000 20-09-211-00000 20-09-211-00000 20-09-211-000000 20-10-310-031-0000 20-10-310-031-0000 20-10-310-031-0000 20-10-310-031-0000 20-10-310-031-0000 20-10-310-031-0000 20-10-310-031-0000 20-10-310-031-0000 20-10-310-031-0000 20-10-310-031-0000 20-10-310-031-0000 20-10-310-031-0000 20-10-310-031-0000 20-10-310-031-0000 20-10-310-031-0000 20-10-310-031-0000 20-10-310-031-0000 | 4516 S CALUMET AVE 4218 S PRAIRIE AVE 4218 S PRAIRIE AVE 43935 S DEARBORN ST 4215 S PRINCETON AVE 4228 S CALUMET AVE 4241 S MICHIGAN AVE 4228 S CALUMET AVE 4441 S MICHIGAN AVE 4525 S WABASH AVE 621 E 45TH ST 424 E 47TH ST 4108 S CALUMET AVE 4250 S WABASH AVE 5108 S PRINCETON AVE 5108 S PRINCETON AVE 5310 S LA SALLE ST 424 E 45TH PL 4755 S PRINCETON AVE 5547 S WENTWORTH AVE 5548 S PERRY AVE 5548 S LAFAYETTE AVE 5548 S LAFAYETTE AVE 5647 S LAFAYETTE AVE 5648 S LAFAYETTE AVE 5649 S LAFAYETTE AVE 5649 S LAFAYETTE AVE 5641 S LAFAYETTE AVE 5657 S LAFAYETTE AVE 5647 S LAFAYETTE AVE 5648 S LAFAYETTE AVE 5649 S LAFAYETTE AVE 5659 S LAFAYETTE AVE 5649 S LAFAYETTE AVE 5651 S INDIANA AVE 5144 S PRINCETON AVE 5330 S SHIELDS AVE 5300 S SHIELDS AVE 5300 S SHIELDS AVE 5300 S SHIELDS AVE 5316 S PRAIRIE AVE 5321 S PRAIRIE AVE 5331 S PRAIRIE AVE 5333 S PRAIRIE AVE 5333 S PRAIRIE AVE 5337 S PRAIRIE AVE 5338 S INDIANA AVE 5341 S INDIANA AVE 5341 S INDIANA AVE 5341 S INDIANA AVE 5342 S INDIANA AVE 5343 S INDIANA AVE | Owned by City Ow | RM-5 RM-5 RM-5 RM-5 RM-5 PD 1143 RS-3 RM-5 RM-5 RM-5 RM-5 RM-5 RM-5 RM-5 RM-5 | 3 GRAND BOULEVARD 4 GRAND BOULEVARD 5 GRAND BOULEVARD 5 FULLER PARK 5 FULLER PARK 6 WASHINGTON PARK 7 WASHINGTON PARK 8 WASHINGTON PARK 9 WASHINGTON PARK 9 WASHINGTON PARK 10 WASHINGTON PARK 11 WASHINGTON PARK 12 WASHINGTON PARK 13 FULLER PARK 14 FULLER PARK 15 FULLER PARK 15 FULLER PARK 16 FULLER PARK 17 FULLER PARK 18 WASHINGTON PARK 19 WASHINGTON PARK 20 WASHINGTON PARK 21 WASHINGTON PARK 22 WASHINGTON PARK 23 WASHINGTON PARK 24 WASHINGTON PARK 25 WASHINGTON PARK 26 WASHINGTON PARK 27 WASHINGTON PARK 27 WASHINGTON PARK 28 WASHINGTON PARK 28 WASHINGTON PARK 29 WASHINGTON PARK 20 WASHINGTON PARK 20 WASHINGTON PARK 20 WASHINGTON PARK 21 WASHINGTON PARK 22 WASHINGTON PARK 23 WASHINGTON PARK 24 WASHINGTON PARK 25 WASHINGTON PARK 25 WASHINGTON PARK 26 WASHINGTON PARK 27 WASHINGTON PARK 27 WASHINGTON PARK 27 WASHINGTON PARK 28 WASHINGTON PARK 28 WASHINGTON PARK 29 WASHINGTON PARK 29 WASHINGTON PARK 20 WASHINGTON PARK 20 WASHINGTON PARK 20 WASHINGTON PARK 21 WASHINGTON P | Partially Verified Unverified - | 4/2/2004 |
| 20-03-316-019-0000 20-03-121-025-0000 20-03-121-025-0000 20-04-206-040-0000 20-04-206-040-0000 20-03-22-018-0000 20-03-308-011-0000 20-03-318-009-0000 20-03-318-009-0000 20-03-416-013-0000 20-03-116-013-0000 20-03-116-013-0000 20-03-116-013-0000 20-03-12-018-0000 20-03-22-018-0000 20-03-22-018-0000 20-03-22-018-0000 20-03-22-018-0000 20-16-205-033-0000 20-16-205-033-0000 20-16-207-038-0000 20-16-207-038-0000 20-16-207-038-0000 20-16-207-038-0000 20-16-207-038-0000 20-16-207-038-0000 20-16-207-038-0000 20-16-207-038-0000 20-16-207-038-0000 20-16-207-038-0000 20-16-207-038-0000 20-16-207-038-0000 20-16-207-038-0000 20-16-207-038-0000 20-16-207-038-0000 20-16-207-038-0000 20-03-400-025-0000 20-03-400-025-0000 20-03-400-0000 20-03-400-0000 20-10-310-031-00000 20-10-311-020-0000 20-10-311-020-0000 20-10-311-020-0000 20-10-311-030-0000 20-10-311-012-00000 20-10-312-012-0000 20-10-310-0312-0000 20-10-311-031-00000 20-10-311-031-00000 20-10-311-031-00000 20-10-311-031-00000 20-10-311-031-00000 20-10-311-031-00000 20-10-311-031-00000 20-10-310-031-00000 20-10-310-031-00000 20-10-310-031-00000 20-10-310-031-00000 20-10-310-031-00000 20-10-310-031-00000 20-10-310-031-00000 20-10-310-031-00000 20-10-310-0310-00000 20-10-310-0310-00000 20-10-310-0310-00000 20-10-310-0310-00000 20-10-310-0310-00000 20-10-310-0310-00000 20-10-310-0310-00000 20-10-310-0310-00000 20-10-310-0310-00000 20-10-310-0310-00000 20-10-310-0310-00000 20-10-310-0310-00000 20-10-310-0310-00000 20-10-310-0310-00000 20-10-310-0310-00000 20-10-310-0310-00000 20-10-310-0310-00000 20-10-310-0310-00000 20-10-310-0310-000000 20-10-310-0310-00000 20-10-310-0310-00000 20-10-310-0310-0000000000000000000000000 | 4516 S CALUMET AVE 4218 S PRAIRIE AVE 4218 S PRAIRIE AVE 4393 S DEARBORN ST 4215 S PRINCETON AVE 4228 S CALUMET AVE 4241 S MICHIGAN AVE 4241 S MICHIGAN AVE 4525 S WABASH AVE 621 E 45TH ST 424 E 47TH ST 426 E 47TH ST 427 S PRINCETON AVE 428 S CALUMET AVE 428 S CALUMET AVE 428 S PRINCETON AVE 5310 S LA SALLE ST 424 E 46TH PL 4755 S PRINCETON AVE 5547 S WENTWORTH AVE 5548 S PERRY AVE 5548 S LAFAYETTE AVE 5647 S WENTWORTH AVE 5548 S LAFAYETTE AVE 5647 S LAFAYETTE AVE 5647 S LAFAYETTE AVE 5648 S LAFAYETTE AVE 5647 S LAFAYETTE AVE 5647 S LAFAYETTE AVE 5647 S LAFAYETTE AVE 5647 S LAFAYETTE AVE 5648 S LAFAYETTE AVE 5647 S LAFAYETTE AVE 5647 S LAFAYETTE AVE 5648 S LAFAYETTE AVE 5647 S LAFAYETTE AVE 5657 S LAFAYETTE AVE 5647 S LAFAYETTE AVE 5657 S LAFAYETTE AVE 5658 S LAFAYETTE AVE 5658 S LAFAYETTE AVE 5658 S LAFAYETTE AVE 5658 S LAFAYETTE AVE 5659 S LAFAYETTE AVE 5659 S LAFAYETTE AVE 5162 S CALUMET AVE 5308 S PRINCETON AVE 5308 S INDIANA AVE 5316 S PRAIRIE AVE 5316 S PRAIRIE AVE 5316 S PRAIRIE AVE 5334 S PRINCETON AVE 5335 S PRINCETON AVE 5337 S PRAIRIE AVE 5338 S PRINCETON AVE 5338 S PRINCETON AVE 5338 S PRINCETON AVE 5337 S PRAIRIE AVE 5316 S WABASH AVE 5316 S MICHIGAN AVE | Owned by City Ow | RM-5 RM-5 RM-5 RM-5 RM-5 RM-5 RM-5 RM-5 | 3 GRAND BOULEVARD 3 FULLER PARK 3 FULLER PARK 3 FULLER PARK 3 WASHINGTON PARK 4 WASHINGTON PARK 5 WASHINGTON PARK 5 WASHINGTON PARK 6 GRAND BOULEVARD 7 GRAND BOULEVARD 8 GRAND BOULEVARD 9 GRAND BOULEVARD 9 GRAND BOULEVARD 1 GRAND BOULEVARD 1 GRAND BOULEVARD 1 GRAND BOULEVARD 2 GRAND BOULEVARD 3 WASHINGTON PARK 4 FULLER PARK 5 FULLER PARK 5 FULLER PARK 6 GRAND BOULEVARD 7 GRAND BOULEVARD 7 GRAND BOULEVARD 8 GRAND BOULEVARD 9 GRAND BOULEVARD 9 GRAND BOULEVARD 1 GRAND BOULEVARD 2 GRAND BOULEVARD 3 FULLER PARK 3 GRAND BOULEVARD 4 GRAND BOULEVARD 5 FULLER PARK 6 GRAND BOULEVARD 7 GRAND BOULEVARD 8 GRAND BOULEVARD 9 GRAND | Partially Verified Unverified - Verified - Verified - Verified - Verified - Unverified - Unverif | 4/2/2004 |

| 20-03-422-023-0000 | 4644 S VINCENNES AVE | Owned by City | - | RM-5 | 3 GRAND BOULEVARD | Partially Verified | - | - |
|------------------------------------------|------------------------------------------------------------|--------------------------------|--------|-----------------|----------------------------------------|----------------------------------|------------|------------------------------|
| 20-10-312-025-0000 | 5338 S CALUMET AVE | , , | - | RM-5 | 3 WASHINGTON PARK | Verified | | 2/3/1975 - |
| 20-10-121-031-0000 20-04-206-039-0000 | 5036 S PRAIRIE AVE 3936 S DEARBORN ST | Owned by City Owned by City | - | RM-5 PD 1143 | 3 GRAND BOULEVARD 3 GRAND BOULEVARD | Verified Partially Verified | _ | 4/10/1977 - |
| 20-03-116-016-0000 | 4116 S CALUMET AVE | Owned by City | - | RM-5 | 3 GRAND BOULEVARD | Unverified | - | _ |
| 20-03-121-024-0000 | 4216 S PRAIRIE AVE | | - | RM-5 | 3 GRAND BOULEVARD | Unverified | - | - |
| 20-03-316-001-0000 | 4503 S PRAIRIE AVE | Owned by City | - | RM-5 | 3 GRAND BOULEVARD | Unverified | - | = |
| 20-03-322-011-0000 20-04-216-001-0000 | 4635 S PRAIRIE AVE 4005 S DEARBORN ST | Owned by City Owned by City | - Y | RM-5 RT-4 | 3 GRAND BOULEVARD 3 GRAND BOULEVARD | Unverified Partially Verified | 10/11/1890 | - |
| 20-03-400-020-0000 | 447 E 43RD ST | Owned by City | - | B3-3 | 3 GRAND BOULEVARD | Partially Verified | 10/11/1890 | 4/19/1999 - |
| 20-03-116-026-0000 | 4142 S CALUMET AVE | Owned by City | - | RM-5 | 3 GRAND BOULEVARD | Unverified | - | - |
| 20-04-223-047-0000 | 4156 S WENTWORTH AVE | Owned by City | - | RS-3 | 3 FULLER PARK | Partially Verified | - | = |
| 20-03-122-028-0000 20-04-216-002-0000 | 4210 S CALUMET AVE 4007 S DEARBORN ST | Owned by City | - V | RM-5 RT-4 | 3 GRAND BOULEVARD | Unverified | - | - |
| 20-03-423-028-0000 | 514 E 46TH PL | Owned by City Owned by City | Υ - | RM-5 | 3 GRAND BOULEVARD 3 GRAND BOULEVARD | Unverified Verified | - | 11/21/1985 - |
| 20-10-304-002-0000 | 5107 S INDIANA AVE | Owned by City | - | B3-3 | 3 WASHINGTON PARK | Verified | | 8/30/2000 - |
| 20-09-219-024-0000 | 5000 S WELLS ST | Owned by City | - | B1-1 | 3 FULLER PARK | Verified | | 11/1/2000 - |
| 20-10-200-014-0000 | 451 E 47TH ST | | - | B1-5 | 3 GRAND BOULEVARD | Verified | | 10/22/1996 - |
| 20-04-407-044-0000 20-03-101-010-0000 | 4347 S SHIELDS AVE 3921 S WABASH AVE | Owned by City Owned by City | - | RS-3 RM-6 | 3 FULLER PARK 3 GRAND BOULEVARD | Verified Verified | | 11/24/2003 - 12/11/1986 - |
| 20-09-416-068-0000 | 5428 S PRINCETON AVE | Owned by City | _ | RS-3 | 3 FULLER PARK | Partially Verified | | 11/8/1973 - |
| 20-03-408-026-0000 | 540 E 44TH PL | Owned by City | - | RT-4 | 3 GRAND BOULEVARD | Partially Verified | - | - |
| 20-16-202-011-0000 | 5543 S PRINCETON AVE | Owned by City | - | RS-3 | 3 ENGLEWOOD | Verified | | 1/10/2006 - |
| 20-16-206-082-0000 20-16-207-015-0000 | 5648 S LAFAYETTE AVE 5541 S LAFAYETTE AVE | Owned by City Owned by City | - | RS-3 RS-3 | 3 WASHINGTON PARK 3 WASHINGTON PARK | Unverified Unverified | - | |
| 20-03-415-017-0000 | 445 E 45TH PL | Owned by City | _ | RM-5 | 3 GRAND BOULEVARD | Unverified | _ | _ |
| 20-04-406-023-0000 | 4334 S SHIELDS AVE | Owned by City | - | RS-3 | 3 FULLER PARK | Unverified | - | - |
| 20-04-406-047-0000 | 4358 S SHIELDS AVE | Owned by City | - | RS-3 | 3 FULLER PARK | Unverified | - | = |
| 17-34-316-005-0000 | 3729 S INDIANA AVE | Owned by City Owned by City | - | RM-5 | 3 DOUGLAS 3 GRAND BOULEVARD | Unverified | - | = |
| 20-03-104-026-0000 17-34-323-012-0000 | 3910 S CALUMET AVE 3801 S MICHIGAN AVE | Owned by City Owned by City | - | M1-3 C1-3 | 3 DOUGLAS | Unverified Unverified | - | - |
| 17-34-321-023-0000 | 3806 S WABASH AVE | Owned by City | - | RM-5 | 3 DOUGLAS | Verified | | 12/23/1987 - |
| 17-34-323-062-0000 | 3755 S MICHIGAN AVE | Owned by City | - | C1-3 | 3 DOUGLAS | Unverified | - | - |
| 20-03-222-010-0000 | 421 E 42ND PL | Owned by City | - | RM-5 | 3 GRAND BOULEVARD | Unverified | - | - |
| 17-34-306-029-0000 17-34-306-031-0000 | 3644 S WABASH AVE 3650 S WABASH AVE | Owned by City Owned by City | - | RM-5 RM-5 | 3 DOUGLAS 3 DOUGLAS | Unverified Unverified | - | = |
| 20-03-409-002-0000 | 513 E 44TH PL | Owned by City | - | RM-5 | 3 GRAND BOULEVARD | Unverified | - | - |
| 17-34-307-007-0000 | 67 E 36TH PL | Owned by City | - | C1-3 | 3 DOUGLAS | Unverified | - | - |
| 17-34-308-013-0000 | 3669 S MICHIGAN AVE | | - | C1-3 | 3 DOUGLAS | Unverified | - | = |
| 20-09-201-033-0000 20-09-201-047-0000 | 4801 S SHIELDS AVE | Owned by City | - | RS-3 | 3 FULLER PARK | Unverified | - | - |
| 20-10-202-009-0000 | 4730 S PRINCETON AVE 4739 S FORRESTVILLE AVE | Owned by City Owned by City | - | RS-3 RM-5 | 3 FULLER PARK 3 GRAND BOULEVARD | Unverified Unverified | - | - |
| 20-10-114-010-0000 | 4937 S MICHIGAN AVE | | - | RM-5 | 3 GRAND BOULEVARD | Unverified | - | = |
| 20-10-121-008-0000 | 215 E 50TH ST | Owned by City | - | RM-5 | 3 GRAND BOULEVARD | Unverified | - | - |
| 20-10-123-003-0000 | 5009 S CALUMET AVE | | - | RM-5 | 3 GRAND BOULEVARD | Unverified | - | - |
| 20-10-103-029-0000 20-10-305-059-0000 | 4752 S PRAIRIE AVE 5216 S CALUMET AVE | Owned by City Owned by City | - | RM-5 RM-5 | 3 GRAND BOULEVARD 3 WASHINGTON PARK | Unverified Unverified | - | - |
| 20-09-416-014-0000 | 5343 S SHIELDS AVE | Owned by City | - | RS-3 | 3 FULLER PARK | Unverified | - | - |
| 20-10-310-004-0000 | 5319 S MICHIGAN AVE | Owned by City | - | RM-5 | 3 WASHINGTON PARK | Unverified | - | - |
| 20-09-218-025-0000 | 5012 S PRINCETON AVE | Owned by City | - | RS-3 | 3 FULLER PARK | Unverified | - | = |
| 20-10-208-015-0000 20-10-300-053-0000 | 429 E 48TH PL 5152 S WABASH AVE | Owned by City Owned by City | - | RM-5 RT-4 | 3 GRAND BOULEVARD 3 WASHINGTON PARK | Unverified Unverified | - | - |
| 20-10-312-018-0000 | 5300 S CALUMET AVE | Owned by City | - | RM-5 | 3 WASHINGTON PARK | Unverified | - | - |
| 20-10-301-064-0000 | 5119 S WABASH AVE | Owned by City | - | RT-4 | 3 WASHINGTON PARK | Unverified | - | - |
| 20-10-302-031-0000 | 5160 S INDIANA AVE | Owned by City | - | RM-5 | 3 WASHINGTON PARK | Unverified | - | - |
| 20-10-313-001-0000 | 5305 S CALUMET AVE | Owned by City | - | RM-5 | 3 WASHINGTON PARK 3 WASHINGTON PARK | Unverified | - | - |
| 20-09-422-093-0000 20-10-304-036-0000 | 5407 S FEDERAL ST 5160 S PRAIRIE AVE | Owned by City Owned by City | - | RS-3 RM-5 | 3 WASHINGTON PARK | Unverified Unverified | - | - |
| 20-10-305-010-0000 | 5151 S PRAIRIE AVE | Owned by City | - | RM-5 | 3 WASHINGTON PARK | Unverified | - | = |
| 20-10-305-012-0000 | 5155 S PRAIRIE AVE | Owned by City | - | RM-5 | 3 WASHINGTON PARK | Unverified | - | - |
| 20-03-316-031-0000 | 4523 S PRAIRIE AVE | Owned by City | - | RM-5 | 3 GRAND BOULEVARD | Verified | | 4/22/1969 - |
| 20-03-316-023-0000 20-03-317-007-0000 | 4534 S CALUMET AVE 4523 S CALUMET AVE | Owned by City Owned by City | - | RM-5 RM-5 | 3 GRAND BOULEVARD 3 GRAND BOULEVARD | Unverified Unverified | - | |
| 20-03-320-020-0000 | 4626 S INDIANA AVE | Owned by City | _ | RM-5 | 3 GRAND BOULEVARD | Unverified | - | - |
| 20-03-110-017-0000 | 4012 S CALUMET AVE | Owned by City | - | RM-5 | 3 GRAND BOULEVARD | Unverified | - | - |
| 20-03-111-010-0000 | 4045 S CALUMET AVE | Owned by City | - | RM-5 | 3 GRAND BOULEVARD | Unverified | - | - |
| 20-04-415-015-0000 | 4465 S SHIELDS AVE | Owned by City | - | RS-3 | 3 FULLER PARK | Verified | | 7/10/1974 - |
| 20-03-315-017-0000 20-03-121-035-0000 | 4549 S INDIANA AVE 4248 S PRAIRIE AVE | Owned by City Owned by City | - | RM-5 RM-5 | 3 GRAND BOULEVARD 3 GRAND BOULEVARD | Unverified Unverified | - | - |
| 20-03-123-009-0000 | 4223 S CALUMET AVE | Owned by City | - | RM-5 | 3 GRAND BOULEVARD | Unverified | - | = |
| 20-03-314-017-0000 | 4500 S INDIANA AVE | Owned by City | - | RM-5 | 3 GRAND BOULEVARD | Unverified | - | - |
| 20-03-304-013-0000 | 4329 S PRAIRIE AVE | Owned by City | - | RM-5 | 3 GRAND BOULEVARD | Unverified | - | - |
| 20-03-120-014-0000 20-03-422-007-0000 | 4200 S INDIANA AVE 429 E 46TH PL | Owned by City Owned by City | - | RM-6 RM-5 | 3 GRAND BOULEVARD 3 GRAND BOULEVARD | Unverified Unverified | - | - |
| 20-03-422-017-0000 | 420 E 47TH ST | Owned by City | _ | B3-3 | 3 GRAND BOULEVARD | Unverified | - | - |
| 20-03-118-005-0000 | 4229 S STATE ST | Owned by City | - | M1-2 | 3 GRAND BOULEVARD | Unverified | - | - |
| 20-03-422-030-0000 | 4652 S VINCENNES AVE | Owned by City | - | C2-1 | 3 GRAND BOULEVARD | Partially Verified | - | - |
| 20-09-219-049-0000 | 236 W 51ST ST | Owned by City | - | B1-1 | 3 FULLER PARK | Verified | | 9/27/2002 - |
| 20-03-401-018-0000 20-03-101-005-0000 | 4341 S VINCENNES AVE 3950 S MICHIGAN AVE | Owned by City Owned by City | - | RM-5 M1-3 | 3 GRAND BOULEVARD 3 GRAND BOULEVARD | Verified Verified | | 11/2/1999 - 1/14/1988 - |
| 20-03-113-004-0000 | 4111 S WABASH AVE | Owned by City | - | RM-5 | 3 GRAND BOULEVARD | Partially Verified | - | - |
| 20-10-311-003-0000 | 215 E 53RD ST | Owned by City | - | RM-5 | 3 WASHINGTON PARK | Verified | | 4/11/1995 - |
| 20-10-110-027-0000 | 4848 S CALUMET AVE | Owned by City | - | RM-5 | 3 GRAND BOULEVARD | Verified | | 9/22/1980 - |
| 20-10-301-061-0000 20-09-211-034-0000 | 5145 S WABASH AVE 4910 S PRINCETON AVE | Owned by City Owned by City | - | RT-4 RS-3 | 3 WASHINGTON PARK 3 FULLER PARK | Verified Verified | | 8/30/2000 - 1/31/2005 - |
| 20-16-204-031-0000 | 5651 S WENTWORTH AVE | Owned by City | _ | B3-1 | 3 ENGLEWOOD | Unverified | - | 1/31/2003 - |
| 20-16-206-056-0000 | 5530 S LAFAYETTE AVE | Owned by City | - | RS-3 | 3 WASHINGTON PARK | Unverified | = | = |
| 20-04-406-029-0000 | 4350 S SHIELDS AVE | Owned by City | - | RS-3 | 3 FULLER PARK | Unverified | - | - |
| 20-03-104-034-0000 | 311 E PERSHING RD | Owned by City | - | B3-3 | 3 GRAND BOULEVARD | Unverified | - | - |
| 20-03-222-011-0000 20-03-222-021-0000 | 423 E 42ND PL 447 E 42ND PL | Owned by City Owned by City | - | RM-5 RM-5 | 3 GRAND BOULEVARD 3 GRAND BOULEVARD | Unverified Unverified | - | - |
| 17-34-306-032-0000 | 3652 S WABASH AVE | Owned by City | - | RM-5 | 3 DOUGLAS | Unverified | - | - |
| 17-34-306-048-0000 | 14 E 37TH ST | Owned by City | - | C2-3 | 3 DOUGLAS | Unverified | - | - |
| 17-34-309-011-0000 | 3519 S INDIANA AVE | Owned by City | - | C1-3 | 3 DOUGLAS | Unverified | - | - |
| 20-03-414-031-0000 20-10-123-020-0000 | 4512 S VINCENNES AVE 5022 S DR MARTIN LUTHER KING JR DR | Owned by City Owned by City | - | RM-5 B3-3 | 3 GRAND BOULEVARD 3 GRAND BOULEVARD | Unverified Unverified | = | = |
| 20-10-123-020-0000 | 4727 S FORRESTVILLE AVE | Owned by City Owned by City | - | B3-3 RM-5 | 3 GRAND BOULEVARD | Unverified | _ | - |
| 20-09-201-007-0000 | 309 W 47TH ST | Owned by City | - | C1-2 | 3 FULLER PARK | Partially Verified | - | - |
| 20-10-117-010-0000 | 4937 S CALUMET AVE | Owned by City | - | RM-5 | 3 GRAND BOULEVARD | Unverified | - | - |
| 20-10-122-006-0000 | 5031 S PRAIRIE AVE | Owned by City | - | RM-5 | 3 GRAND BOULEVARD | Unverified | - | - |
| 20-09-400-006-0000 | 313 W 51ST ST | Owned by City | | RS-3 | 3 FULLER PARK | Unverified | | - |
| | | | | | | | | |

| 20-10-307-012-0000 | 5345 S STATE ST | Owned by City | - | M1-2 | 3 WASHINGTON PARK | Unverified | |
|------------------------------------------|------------------------------------------------------------|--------------------------------|---|----------------|----------------------------------------|------------------------------------------|----------------------------|
| 20-09-414-048-0000 | 346 W 54TH PL | Owned by City | - | RS-3 | 3 FULLER PARK | Unverified | - |
| 20-09-416-006-0000 | 5319 S SHIELDS AVE | Owned by City | - | RS-3 | 3 FULLER PARK | Unverified | - |
| 20-09-416-018-0000 20-09-416-046-0000 | 5355 S SHIELDS AVE 5324 S PRINCETON AVE | Owned by City Owned by City | - | RS-3 RS-3 | 3 FULLER PARK 3 FULLER PARK | Unverified Unverified | |
| 20-09-211-003-0000 | 321 W 48TH PL | Owned by City | - | RS-3 | 3 FULLER PARK | Unverified | _ |
| 20-10-310-051-0000 | 5420 S INDIANA AVE | Owned by City | - | RM-5 | 3 WASHINGTON PARK | Unverified | - |
| 20-10-109-021-0000 | 4826 S PRAIRIE AVE | Owned by City | - | RM-5 | 3 GRAND BOULEVARD | Unverified | - |
| 20-09-417-040-0000 | 5306 S WELLS ST | Owned by City | - | RS-3 | 3 FULLER PARK | Unverified | - |
| 20-10-312-009-0000 20-10-312-019-0000 | 5329 S PRAIRIE AVE 5312 S CALUMET AVE | Owned by City Owned by City | - | RM-5 RM-5 | 3 WASHINGTON PARK 3 WASHINGTON PARK | Unverified Unverified | - |
| 20-10-302-003-0000 | 5121 S MICHIGAN AVE | Owned by City | - | RM-5 | 3 WASHINGTON PARK | Unverified | - |
| 20-15-103-015-0000 | 224 E 55TH PL | Owned by City | - | B1-2 | 3 WASHINGTON PARK | Unverified | - |
| 20-10-100-027-0000 | 4722 S WABASH AVE | Owned by City | - | RT-4 | 3 GRAND BOULEVARD | Unverified | - |
| 20-10-101-005-0000 | 4715 S WABASH AVE | Owned by City | - | B3-2 | 3 GRAND BOULEVARD | Unverified | - |
| 20-10-314-005-0000 | 5417 S INDIANA AVE 5109 S INDIANA AVE | Owned by City Owned by City | - | RM-5 RM-5 | 3 WASHINGTON PARK 3 WASHINGTON PARK | Unverified Unverified | |
| 20-10-304-048-0000 | 5240 S PRAIRIE AVE | Owned by City | _ | RM-5 | 3 WASHINGTON PARK | Unverified | - |
| 20-10-305-011-0000 | 5153 S PRAIRIE AVE | Owned by City | - | RM-5 | 3 WASHINGTON PARK | Unverified | - |
| 20-10-305-013-0000 | 5157 S PRAIRIE AVE | Owned by City | - | RM-5 | 3 WASHINGTON PARK | Unverified | - |
| 20-10-312-026-0000 | 5342 S CALUMET AVE | Owned by City | - | RM-5 | 3 WASHINGTON PARK | Verified | 8/3/1977 - |
| 20-03-209-059-0000 20-03-122-018-0000 | 4016 S VINCENNES AVE 4237 S PRAIRIE AVE | Owned by City Owned by City | - | RT-4 RM-5 | 3 GRAND BOULEVARD 3 GRAND BOULEVARD | Unverified Unverified | - |
| 20-03-122-018-0000 | 4627 S PRAIRIE AVE | Owned by City | - | RM-5 | 3 GRAND BOULEVARD | Unverified | |
| 20-03-322-014-0000 | 4647 S PRAIRIE AVE | Owned by City | - | RM-5 | 3 GRAND BOULEVARD | Unverified | - |
| 20-03-322-017-0000 | 4600 S CALUMET AVE | Owned by City | - | RM-5 | 3 GRAND BOULEVARD | Unverified | - |
| 20-03-116-015-0000 | 4114 S CALUMET AVE | Owned by City | - | RM-5 | 3 GRAND BOULEVARD | Unverified | - |
| 20-03-306-002-0000 | 4405 S STATE ST | Owned by City | - | C1-2 RM-5 | 3 GRAND BOULEVARD 3 GRAND BOULEVARD | Unverified | - |
| 20-03-304-021-0000 20-03-304-022-0000 | 4351 S PRAIRIE AVE 4353 S PRAIRIE AVE | Owned by City Owned by City | - | RM-5 | 3 GRAND BOULEVARD | Unverified Unverified | |
| 20-03-110-012-0000 | 5047 S PRAIRIE AVE | Owned by City | - | B3-3 | 3 GRAND BOULEVARD | Verified | 11/8/1971 - |
| 20-10-301-043-0000 | 5144 S MICHIGAN AVE | Owned by City | - | RM-5 | 3 WASHINGTON PARK | Verified | 1/19/1995 - |
| 20-04-206-041-0000 | 3947 S DEARBORN ST | Owned by City | - | PD 1143 | 3 GRAND BOULEVARD | Partially Verified | - |
| 20-04-417-021-0000 | 4442 S WENTWORTH AVE | Owned by City | - | B3-1 | 3 FULLER PARK | Verified | 12/18/1997 - |
| 20-09-219-031-0000 20-03-409-025-0000 | 5018 S WELLS ST 4444 S ST LAWRENCE AVE | Owned by City Owned by City | - | B1-1 RT-4 | 3 FULLER PARK 3 GRAND BOULEVARD | Verified Verified | 1/25/2005 - 4/21/1975 - |
| 20-03-423-021-0000 | 539 E 46TH ST | Owned by City | - | RT-4 | 3 GRAND BOULEVARD | Verified | 2/3/1975 - |
| 20-03-501-013-6003 | 201 E 40TH ST | Owned by City | - | RM-5 | 3 GRAND BOULEVARD | Verified | 9/3/1986 - |
| 20-16-202-039-0000 | 5655 S PRINCETON AVE | Owned by City | - | RS-3 | 3 ENGLEWOOD | Unverified | |
| 20-16-204-051-0000 | 5624 S LA SALLE ST | Owned by City | - | RS-3 | 3 ENGLEWOOD | Unverified | - |
| 20-16-204-052-0000 | 5626 S LA SALLE ST | Owned by City | - | RS-3 | 3 ENGLEWOOD | Unverified | - |
| 20-16-205-040-0000 17-22-105-018-0000 | 5614 S PERRY AVE 1349 S MICHIGAN AVE | Owned by City Owned by City | - | RS-3 PD 499 | 3 WASHINGTON PARK 3 NEAR SOUTH SIDE | Unverified Unverified | - |
| 20-16-207-022-0000 | 5607 S LAFAYETTE AVE | Owned by City | - | RS-3 | 3 WASHINGTON PARK | Unverified | |
| 20-03-415-014-0000 | 437 E 45TH PL | Owned by City | - | RM-5 | 3 GRAND BOULEVARD | Unverified | - |
| 20-03-107-022-0000 | 4009 S WABASH AVE | Owned by City | - | M1-3 | 3 GRAND BOULEVARD | Unverified | - |
| 17-34-323-013-0000 | 3803 S MICHIGAN AVE | Owned by City | - | C1-3 | 3 DOUGLAS | Unverified | - |
| 17-34-303-016-0000 20-03-407-035-0000 | 10 E 36TH PL 4426 S VINCENNES AVE | Owned by City Owned by City | - | C1-3 RM-5 | 3 DOUGLAS 3 GRAND BOULEVARD | Unverified Unverified | - |
| 17-34-306-021-0000 | 27 E 36TH PL | Owned by City | - | RM-5 | 3 DOUGLAS | Unverified | |
| 17-34-306-023-0000 | 31 E 36TH PL | Owned by City | - | RM-5 | 3 DOUGLAS | Unverified | _ |
| 17-34-306-040-0000 | 3668 S WABASH AVE | Owned by City | - | RM-5 | 3 DOUGLAS | Unverified | - |
| 20-03-401-037-0000 | 4338 S FORRESTVILLE AVE | Owned by City | - | RT-4 | 3 GRAND BOULEVARD | Unverified | - |
| 20-09-201-026-0000 | 4753 S SHIELDS AVE | Owned by City | - | RS-3 | 3 FULLER PARK | Unverified | - |
| 20-09-201-029-0000 20-09-201-049-0000 | 4759 S SHIELDS AVE 4736 S PRINCETON AVE | Owned by City Owned by City | - | RS-3 RS-3 | 3 FULLER PARK 3 FULLER PARK | Unverified Unverified | - |
| 20-10-202-017-0000 | 4726 S ST LAWRENCE AVE | Owned by City | - | RM-5 | 3 GRAND BOULEVARD | Unverified | |
| 20-10-115-004-0000 | 4930 S PRAIRIE AVE | Owned by City | - | RM-5 | 3 GRAND BOULEVARD | Unverified | - |
| 20-10-104-013-0000 | 4757 S PRAIRIE AVE | Owned by City | - | RM-5 | 3 GRAND BOULEVARD | Unverified | - |
| 20-10-104-022-0000 | 4730 S CALUMET AVE | Owned by City | - | RM-5 | 3 GRAND BOULEVARD | Unverified | - |
| 20-10-306-024-0000 20-10-307-023-0000 | 5217 S CALUMET AVE 5326 S WABASH AVE | Owned by City Owned by City | - | RM-5 RT-4 | 3 WASHINGTON PARK 3 WASHINGTON PARK | Unverified Unverified | - |
| 20-09-414-049-0000 | 346 W 54TH PL | Owned by City | - | RS-3 | 3 FULLER PARK | Unverified | |
| 20-09-416-047-0000 | 5328 S PRINCETON AVE | Owned by City | - | RS-3 | 3 FULLER PARK | Unverified | _ |
| 20-10-311-007-0000 | 5323 S INDIANA AVE | Owned by City | - | RM-5 | 3 WASHINGTON PARK | Unverified | - |
| 20-10-311-021-0000 | 5318 S PRAIRIE AVE | Owned by City | - | RM-5 | 3 WASHINGTON PARK | Unverified | |
| 20-10-113-014-0000 20-09-218-036-0000 | 4937 S WABASH AVE 5040 S PRINCETON AVE | Owned by City | - | RT-4 RS-3 | 3 GRAND BOULEVARD 3 FULLER PARK | Unverified Unverified | - |
| 20-09-219-002-0000 | 5005 S PRINCETON AVE | Owned by City Owned by City | - | RS-3 | 3 FULLER PARK | Unverified | |
| 20-09-219-011-0000 | 5025 S PRINCETON AVE | Owned by City | - | RS-3 | 3 FULLER PARK | Unverified | _ |
| 20-10-301-015-0000 | 5155 S WABASH AVE | Owned by City | - | RT-4 | 3 WASHINGTON PARK | Unverified | - |
| 20-10-313-005-0000 | 5327 S CALUMET AVE | Owned by City | - | RM-5 | 3 WASHINGTON PARK | Unverified | - |
| 20-09-422-063-0000 20-09-422-075-0000 | 5410 S DEARBORN ST | Owned by City | - | RS-3 RS-3 | 3 WASHINGTON PARK | Unverified | - |
| 20-10-314-002-0000 | 5440 S DEARBORN ST 215 E 54TH ST | Owned by City Owned by City | - | RS-3 RM-5 | 3 WASHINGTON PARK 3 WASHINGTON PARK | Unverified Unverified | |
| 20-10-119-008-0000 | 5019 S WABASH AVE | Owned by City | - | RT-4 | 3 GRAND BOULEVARD | Partially Verified | - |
| 20-03-418-044-0000 | 620 E 46TH ST | Owned by City | - | RT-4 | 3 GRAND BOULEVARD | Partially Verified | |
| 20-03-122-034-0000 | 4224 S CALUMET AVE | Owned by City | - | RM-5 | 3 GRAND BOULEVARD | Partially Verified | - |
| 20-10-314-017-0000 | 5414 S PRAIRIE AVE | Owned by City | - | RM-5 | 3 WASHINGTON PARK | Partially Verified | - |
| 20-09-410-014-0000 20-10-104-023-0000 | 5231 S PRINCETON AVE 4732 S CALUMET AVE | Owned by City Owned by City | - | RS-3 RM-5 | 3 FULLER PARK 3 GRAND BOULEVARD | Unverified Partially Verified | - |
| 20-10-104-023-0000 | 5030 S CALUMET AVE | Owned by City | - | RM-5 | 3 GRAND BOULEVARD | Partially Verified | |
| 20-03-106-034-0000 | 4033 S STATE ST | Owned by City | - | M1-2 | 3 GRAND BOULEVARD | Unverified | _ |
| 20-10-314-015-0000 | 5408 S PRAIRIE AVE | Owned by City | - | RM-5 | 3 WASHINGTON PARK | Partially Verified | - |
| 17-34-318-007-0000 | 3719 S GILES AVE | Owned by City | - | RM-5 | 3 DOUGLAS | Partially Verified | - |
| 20-03-200-006-0000 20-16-206-081-0000 | 3921 S DR MARTIN LUTHER KING JR DR 5642 S LAFAYETTE AVE | Owned by City Owned by City | - | RM-5 RS-3 | 3 GRAND BOULEVARD 3 WASHINGTON PARK | Partially Verified Unverified | |
| 17-34-313-009-0000 | 3708 S WABASH AVE | Owned by City | _ | RM-5 | 3 DOUGLAS | Partially Verified | |
| 20-10-311-019-0000 | 5310 S PRAIRIE AVE | Owned by City | - | RM-5 | 3 WASHINGTON PARK | Partially Verified | - |
| 20-03-401-036-0000 | 4336 S FORRESTVILLE AVE | Owned by City | - | RT-4 | 3 GRAND BOULEVARD | Partially Verified | - |
| 20-10-305-046-0000 | 5246 S CALUMET AVE | Owned by City | - | RM-5 | 3 WASHINGTON PARK | Partially Verified | - |
| 20-16-205-015-0000 | 5631 S LA SALLE ST | Owned by City | - | M1-1 RM-5 | 3 ENGLEWOOD 3 GRAND BOLLEVARD | Unverified Partially Verified | - |
| 20-03-222-020-0000 20-03-109-041-0000 | 445 E 42ND PL 4052 S PRAIRIE AVE | Owned by City Owned by City | - | RM-5 RM-5 | 3 GRAND BOULEVARD 3 GRAND BOULEVARD | Partially Verified Partially Verified | |
| 20-03-302-020-0000 | 4344 S INDIANA AVE | Owned by City | - | RM-5 | 3 GRAND BOULEVARD | Unverified | - |
| 20-09-310-002-0000 | 5203 S UNION AVE | Owned by City | - | RS-3 | 3 NEW CITY | Unverified | - |
| 20-09-302-014-0000 | 5135 S UNION AVE | Owned by City | - | RS-3 | 3 NEW CITY | Partially Verified | - |
| 20-16-205-047-0000 | 5632 S PERRY AVE | Owned by City | - | RS-3 B3-3 | 3 WASHINGTON PARK | Partially Verified | - |
| 20-03-303-027-0000 20-09-212-033-0000 | 221 E 43RD ST 4955 S PRINCETON AVE | Owned by City Owned by City | - | B3-3 RS-3 | 3 GRAND BOULEVARD 3 FULLER PARK | Unverified Unverified | |
| 20-03-106-016-0000 | 4008 S WABASH AVE | Owned by City | - | RM-5 | 3 GRAND BOULEVARD | Partially Verified | - |
| | | | | | | | |
| | | | | | | | |

| 20-04-222-069-0000 | 4248 S WELLS ST | Owned by City - | RS-3 | 3 FULLER PARK | Unverified - | - |
|----------------------------------------------------------------|---------------------------------------------------------------------------------------------------|-------------------------------------------------------|----------------------|---------------------------------------------------|--------------------------------------------------------------------------------------------------------------------------------------------------------------------------------------------------------------------------------------------------------------------------------------------------------------------------------------------------------------------------------------------------------------------------------------------------------------------------------------------------------------------------------------------------------------------------------------------------------------------------------------------------------------------------------------------------------------------------------------------------------------------------------------------------------------------------------------------------------------------------------------------------------------------------------------------------------------------------------------------------------------------------------------------------------------------------------------------------------------------------------------------------------------------------------------------------------------------------------------------------------------------------------------------------------------------------------------------------------------------------------------------------------------------------------------------------------------------------------------------------------------------------------------------------------------------------------------------------------------------------------------------------------------------------------------------------------------------------------------------------------------------------------------------------------------------------------------------------------------------------------------------------------------------------------------------------------------------------------------------------------------------------------------------------------------------------------------------------------------------------------|------------------|
| 20-16-206-073-0000 | 5620 S LAFAYETTE AVE | Owned by City - | RS-3 | 3 WASHINGTON PARK | Partially Verified - | - |
| 17-34-300-037-0000 | 3518 S WABASH AVE | Owned by City - | B3-3 | 3 DOUGLAS | Unverified - | - |
| 20-03-108-012-0000 | 4049 S MICHIGAN AVE | Owned by City - | RM-5 | 3 GRAND BOULEVARD | Unverified - | - |
| 20-10-312-014-0000 | 5345 S PRAIRIE AVE | Owned by City - | RM-5 | 3 WASHINGTON PARK | Partially Verified - | _ |
| 20-10-305-030-0000 | 5243 S PRAIRIE AVE | Owned by City - | RM-5 | 3 WASHINGTON PARK | Partially Verified - | |
| | | | | | | |
| 20-03-122-042-0000 | 4242 S CALUMET AVE | Owned by City - | RM-5 | 3 GRAND BOULEVARD | Partially Verified - | - |
| 20-15-104-011-0000 | 347 E GARFIELD BLVD | Owned by City - | B1-2 | 3 WASHINGTON PARK | Partially Verified - | - |
| 20-03-310-017-0000 | 4453 S PRAIRIE AVE | Owned by City - | RM-5 | 3 GRAND BOULEVARD | Partially Verified - | - |
| 20-03-304-025-0000 | 4310 S CALUMET AVE | Owned by City - | RM-5 | 3 GRAND BOULEVARD | Partially Verified - | - |
| 20-03-418-011-0000 | 629 E 45TH ST | Owned by City - | RT-4 | 3 GRAND BOULEVARD | Partially Verified - | - |
| 20-09-416-028-0000 | 5421 S SHIELDS AVE | Owned by City - | RS-3 | 3 FULLER PARK | Unverified - | - |
| 20-03-104-029-0000 | 3916 S CALUMET AVE | Owned by City - | M1-3 | 3 GRAND BOULEVARD | Unverified - | - |
| 20-09-318-026-0000 | 5304 S LOWE AVE | Owned by City - | RS-3 | 3 NEW CITY | Unverified - | _ |
| 20-10-100-037-0000 | 4724 S WABASH AVE | Owned by City - | RT-4 | 3 GRAND BOULEVARD | Partially Verified - | _ |
| 20-10-123-011-0000 | 5027 S CALUMET AVE | | RM-5 | 3 GRAND BOULEVARD | Partially Verified - | |
| | | Owned by City - | | 3 FULLER PARK | | - |
| 20-04-222-051-0000 | 4217 S PRINCETON AVE | Owned by City - | RS-3 | | Partially Verified - | - |
| 20-10-110-026-0000 | 4846 S CALUMET AVE | Owned by City - | RM-5 | 3 GRAND BOULEVARD | Partially Verified - | - |
| 20-09-417-015-0000 | 5339 S PRINCETON AVE | Owned by City - | RS-3 | 3 FULLER PARK | Partially Verified - | - |
| 20-16-205-013-0000 | 5607 S LA SALLE ST | Owned by City - | RS-3 | 3 ENGLEWOOD | Partially Verified - | - |
| 20-10-123-005-0000 | 5015 S CALUMET AVE | Owned by City - | RM-5 | 3 GRAND BOULEVARD | Partially Verified - | - |
| 17-27-108-002-0000 | 2313 S STATE ST | Owned by City - | DX-3 | 3 NEAR SOUTH SIDE | Partially Verified - | - |
| 20-16-206-053-0000 | 5524 S LAFAYETTE AVE | Owned by City - | RS-3 | 3 WASHINGTON PARK | Partially Verified - | - |
| 20-10-310-027-0000 | 5433 S MICHIGAN AVE | Owned by City - | RM-5 | 3 WASHINGTON PARK | Partially Verified - | _ |
| | | | RS-3 | | Unverified - | |
| 20-09-410-005-0000 | 5211 S PRINCETON AVE | Owned by City - | | 3 FULLER PARK | | - |
| 20-10-116-021-0000 | 4926 S CALUMET AVE | Owned by City - | POS-2 | 3 GRAND BOULEVARD | Partially Verified - | - |
| 20-09-410-020-0000 | 5247 S PRINCETON AVE | Owned by City - | RS-3 | 3 FULLER PARK | Unverified - | - |
| 20-04-223-027-0000 | 4232 S WELLS ST | Owned by City - | RS-3 | 3 FULLER PARK | Partially Verified - | - |
| 20-16-205-042-0000 | 5620 S PERRY AVE | Owned by City - | RS-3 | 3 WASHINGTON PARK | Partially Verified - | - |
| 20-03-310-018-0000 | 4457 S PRAIRIE AVE | Owned by City - | RM-5 | 3 GRAND BOULEVARD | Partially Verified - | - |
| 20-09-409-008-0000 | 320 W 53RD ST | Owned by City - | RS-3 | 3 FULLER PARK | Partially Verified - | _ |
| 20-16-205-014-0000 | 5619 S LA SALLE ST | Owned by City - | M1-1 | 3 ENGLEWOOD | Unverified - | _ |
| | | | | | | |
| 20-10-310-033-0000 | 5314 S INDIANA AVE | Owned by City - | RM-5 | 3 WASHINGTON PARK | Partially Verified - | - |
| 20-09-302-003-0000 | 5107 S UNION AVE | Owned by City - | RS-3 | 3 NEW CITY | Partially Verified - | - |
| 20-03-200-020-0000 | 513 E PERSHING RD | Owned by City - | B3-3 | 3 GRAND BOULEVARD | Partially Verified - | - |
| 20-09-319-015-0000 | 5337 S LOWE AVE | Owned by City - | RS-3 | 3 NEW CITY | Unverified - | - |
| 20-09-200-029-0000 | 4758 S SHIELDS AVE | Owned by City - | RS-3 | 3 FULLER PARK | Unverified - | - |
| 17-34-306-019-0000 | 23 E 36TH PL | Owned by City - | RM-5 | 3 DOUGLAS | Unverified - | _ |
| 20-09-401-013-0000 | 312 W 52ND ST | Owned by City - | RS-3 | 3 FULLER PARK | Unverified - | _ |
| | | | | 3 GRAND BOULEVARD | | |
| 20-03-321-011-0000 | 4641 S INDIANA AVE | Owned by City - | RM-5 | | Partially Verified - | - |
| 20-09-310-005-0000 | 5209 S UNION AVE | Owned by City - | RS-3 | 3 NEW CITY | Partially Verified - | - |
| 20-03-118-004-0000 | 4215 S STATE ST | Owned by City - | M1-2 | 3 GRAND BOULEVARD | Unverified - | - |
| 20-16-204-055-0000 | 5632 S LA SALLE ST | Owned by City - | RS-3 | 3 ENGLEWOOD | Unverified - | - |
| 20-03-320-016-0000 | 4610 S INDIANA AVE | Owned by City - | RM-5 | 3 GRAND BOULEVARD | Partially Verified - | - |
| 20-03-222-030-0000 | 444 E 43RD ST | Owned by City - | B3-3 | 3 GRAND BOULEVARD | Partially Verified - | - |
| 20-09-319-039-0000 | 5312 S WALLACE ST | Owned by City - | RS-3 | 3 NEW CITY | Unverified - | _ |
| 20-03-310-026-0000 | 4442 S CALUMET AVE | Owned by City - | RM-5 | 3 GRAND BOULEVARD | Partially Verified - | _ |
| 20-03-109-037-0000 | 220 E 41ST ST | Owned by City - | RM-5 | 3 GRAND BOULEVARD | Partially Verified - | |
| 20-03-421-030-0000 | 4010 S VINCENNES AVE | Owned by City - | RT-4 | 3 GRAND BOULEVARD | Partially Verified - | |
| | | | | | | |
| 20-09-410-023-0000 | 5253 S PRINCETON AVE | Owned by City - | RS-3 | 3 FULLER PARK | Partially Verified - | - |
| 20-09-200-039-0000 | 324 W 48TH PL | Owned by City - | RS-3 | 3 FULLER PARK | Partially Verified - | - |
| 20-09-201-040-0000 | 4712 S PRINCETON AVE | Owned by City - | RS-3 | 3 FULLER PARK | Partially Verified - | - |
| 20-09-416-056-0000 | 5358 S PRINCETON AVE | Owned by City - | RS-3 | 3 FULLER PARK | Unverified - | - |
| 20-03-422-005-0000 | 425 E 46TH PL | Owned by City - | RM-5 | 3 GRAND BOULEVARD | Partially Verified - | - |
| 20-10-312-020-0000 | 5318 S CALUMET AVE | Owned by City - | RM-5 | 3 WASHINGTON PARK | Partially Verified - | _ |
| 20-03-116-027-0000 | 4144 S CALUMET AVE | Owned by City - | RM-5 | 3 GRAND BOULEVARD | Partially Verified - | _ |
| 17-27-108-001-0000 | 2311 S STATE ST | Owned by City - | DX-3 | 3 NEAR SOUTH SIDE | Partially Verified - | |
| 20-10-123-024-0000 | 5031 S CALUMET AVE | | RM-5 | 3 GRAND BOULEVARD | | |
| 17-34-326-046-0000 | | Owned by City - | B3-3 | 3 DOUGLAS | Partially Verified - | |
| | 306 E PERSHING RD | Owned by City - | | | Partially Verified - | - |
| 20-04-443-035-0000 | 131 W 46TH PL | Owned by City - | M1-2 | 3 FULLER PARK | Partially Verified - | - |
| 20-09-422-047-0000 | 5400 S FEDERAL ST | Owned by City - | M1-2 | 3 WASHINGTON PARK | Partially Verified - | - |
| 20-09-400-018-0000 | 5112 S PRINCETON AVE | Owned by City - | RS-3 | 3 FULLER PARK | Partially Verified - | - |
| 20-09-201-034-0000 | 4803 S SHIELDS AVE | Owned by City - | RS-3 | 3 FULLER PARK | Partially Verified - | - |
| 17-34-313-006-0000 | 13 E 37TH ST | Owned by City - | C1-3 | 3 DOUGLAS | Partially Verified - | - |
| 20-16-205-005-0000 | 5537 S LA SALLE ST | Owned by City - | RS-3 | 3 ENGLEWOOD | Partially Verified - | _ |
| 20-03-424-024-0000 | 542 E 47TH ST | Owned by City - | B1-3 | 3 GRAND BOULEVARD | Unverified - | _ |
| 20-16-205-006-0000 | 5541 S LA SALLE ST | | RS-3 | 3 ENGLEWOOD | Unverified - | |
| | | Owned by City - | | | | - |
| 20-09-416-043-0000 | 5316 S PRINCETON AVE | Owned by City - | RS-3 | 3 FULLER PARK | Unverified - | - |
| 20-10-105-005-0000 | 4704 S DR MARTIN LUTHER KING JR DR | Owned by City - | B1-5 | 3 GRAND BOULEVARD | Partially Verified - | - |
| 20-16-206-072-0000 | 5616 S LAFAYETTE AVE | Owned by City - | RS-3 | 3 WASHINGTON PARK | Partially Verified - | - |
| 20-10-105-004-0000 | 4702 S DR MARTIN LUTHER KING JR DR | Owned by City - | B1-5 | 3 GRAND BOULEVARD | Partially Verified - | - |
| 20-09-401-011-0000 | 316 W 52ND ST | Owned by City - | RS-3 | 3 FULLER PARK | Unverified - | - |
| 20-09-409-019-0000 | 5246 S PRINCETON AVE | Owned by City - | RS-3 | 3 FULLER PARK | Partially Verified - | - |
| 20-09-310-017-0000 | 5241 S UNION AVE | Owned by City - | RS-3 | 3 NEW CITY | Unverified - | - |
| 20-09-319-040-0000 | 5314 S WALLACE ST | Owned by City - | RS-3 | 3 NEW CITY | Unverified - | - |
| 20-16-206-043-0000 | 5647 S PERRY AVE | Owned by City - | RS-3 | 3 WASHINGTON PARK | Partially Verified - | |
| | | | | | , | - |
| 20-09-211-050-0000 | 4954 S PRINCETON AVE | Owned by City - | RS-3 | 3 FULLER PARK | Unverified - | - |
| 20-10-201-010-0000 | 4710 S FORRESTVILLE AVE | Owned by City - | RM-5 | 3 GRAND BOULEVARD | Partially Verified - | - |
| 20-03-122-037-0000 | 4230 S CALUMET AVE | Owned by City - | RM-5 | 3 GRAND BOULEVARD | Partially Verified - | - |
| 20-03-111-020-0000 | 4022 S DR MARTIN LUTHER KING JR DR | Owned by City - | RM-5 | 3 GRAND BOULEVARD | Partially Verified - | - |
| 20-16-206-006-0000 | 35 W GARFIELD BLVD | Owned by City - | RT-4 | 3 WASHINGTON PARK | Partially Verified - | - |
| 17-34-313-007-0000 | 12 E 37TH PL | Owned by City - | C1-3 | 3 DOUGLAS | Unverified - | - |
| 20-10-109-014-0000 | 219 E 48TH ST | Owned by City - | RM-5 | 3 GRAND BOULEVARD | Partially Verified - | _ |
| 20-10-103-014-0000 | 5136 S PRINCETON AVE | Owned by City - | RS-3 | 3 FULLER PARK | Unverified - | - |
| | | | | | | - |
| 20-09-310-024-0000 | 5200 S LOWE AVE | Owned by City - | RS-3 | 3 NEW CITY | Unverified - | - |
| 20-03-418-001-0000 | 601 E 45TH ST | Owned by City - | RT-4 | 3 GRAND BOULEVARD | Partially Verified - | - |
| 20-09-202-030-0000 | 4761 S PRINCETON AVE | Owned by City - | RS-3 | 3 FULLER PARK | Unverified - | - |
| 17-27-108-013-0000 | 2319 S STATE ST | Owned by City - | DX-3 | 3 NEAR SOUTH SIDE | Partially Verified - | - |
| 20-03-422-029-0000 | 4652 S VINCENNES AVE | Owned by City - | C2-1 | 3 GRAND BOULEVARD | Partially Verified - | - |
| 20-10-302-020-0000 | 5122 S INDIANA AVE | Owned by City - | RM-5 | 3 WASHINGTON PARK | Partially Verified - | - |
| 20-09-416-009-0000 | 5327 S SHIELDS AVE | Owned by City - | RS-3 | 3 FULLER PARK | Partially Verified - | _ |
| | 344 W GARFIELD BLVD | Owned by City - | B3-2 | 3 FULLER PARK | Unverified - | - |
| 20-09-415-003-0000 | | | | | | - |
| 20-09-408-024-0000 | 5222 S PRINCETON AVE | Owned by City - | RS-3 | 3 FULLER PARK | Partially Verified - | - |
| 20-04-409-020-0000 | 4423 S WELLS ST | Owned by City - | RS-3 | 3 FULLER PARK | Partially Verified - | - |
| 20-04-414-026-0000 | 4466 S SHIELDS AVE | Owned by City - | RS-3 | 3 FULLER PARK | Unverified - | - |
| 20-10-104-009-0000 | 4743 S PRAIRIE AVE | Owned by City - | RM-5 | 3 GRAND BOULEVARD | Partially Verified - | - |
| 20-09-417-069-0000 | 4743 3 PRAIRIE AVE | | | | and the same of th | |
| | 5430 S WELLS ST | Owned by City - | RS-3 | 3 FULLER PARK | Unverified - | - |
| 20-09-416-002-0000 | | Owned by City - Owned by City - | RS-3 RS-3 | 3 FULLER PARK 3 FULLER PARK | Unverified - Partially Verified - | - |
| | 5430 S WELLS ST | Owned by City - | | | | - - |
| 20-09-416-002-0000 20-10-122-009-0000 | 5430 S WELLS ST 5306 S SHIELDS AVE 5000 S CALUMET AVE | Owned by City - Owned by City - | RS-3 RM-5 | 3 FULLER PARK 3 GRAND BOULEVARD | Partially Verified - Partially Verified - | - - - |
| 20-09-416-002-0000 20-10-122-009-0000 20-03-323-019-0000 | 5430 S WELLS ST 5306 S SHIELDS AVE 5000 S CALUMET AVE 4640 S DR MARTIN LUTHER KING JR DR | Owned by City - Owned by City - Owned by City - | RS-3 RM-5 B3-3 | 3 FULLER PARK 3 GRAND BOULEVARD 3 GRAND BOULEVARD | Partially Verified - Partially Verified - Partially Verified - | - - - |
| 20-09-416-002-0000 20-10-122-009-0000 | 5430 S WELLS ST 5306 S SHIELDS AVE 5000 S CALUMET AVE | Owned by City - Owned by City - | RS-3 RM-5 | 3 FULLER PARK 3 GRAND BOULEVARD | Partially Verified - Partially Verified - | - - - - |

| 20-10-100-032-0000 | | | | | | |
|----------------------------------------------------------------------------------------------------------------------------------------------------------------------------------------------------------------------------------------------------------------------------------------------------------------------------------------------------------------------------------------------------------------------------------------------------------------------------------------------------------------------------------------------------------------------------------------------------------------------------------------------------------------------------------------------------------------------------------------------------------------------------------------------------------------------------------------------------------------------------------------------------|--------------------------------------------------------------------------------------------------------------------------------------------------------------------------------------------------------------------------------------------------------------------------------------------------------------------------------------------------------------------------------------------------------------------------------------------------------------------------------------------------------------------------------------------------------------------------------------------------------------------------------------------------------------------------------------------------------------------------------------------------------------------------------------------------------------------|-------------------------------------------------------------------------------------------------------------------------------------------------------------------------------------------------------------------------------------------------------------------------------------------------------------------------------------------------------------------------------------------------------------------------------------------------------------------------------------------------------------------------------------------------------------------------------------------------------------------------------------------------------------------------------------------------------------------------------------------------------------------------------------------------------------------------------------------------------------------------------------------------------------------------------------------------------------|------------------------------------------------------------------------------------------------------------------------------------------------------------------------------------------------------|---------------------------------------------------------------------------------------------------------------------------------------------------------------------------------------------------------------------------------------------------------------------------------------------------------------------------------------------------------------------------------------------------------------------------------------------------------------------------------------------------------------------------------------------------------------------------------------------------------------------------------------------------------------------------------------------------------------------------------------------------------------------------------------------------------------------------------------------------------------------------------------------------------------------------------------------------------------------------------------------------------------------------------------------------------------------------------------------------------------------------------------------------------------------------------------------------------------------------------------------------------------------------------------------------------------------------------------------------------------------------------------------------------------------------------------------------------------------------------------------------------------------------------------------------------------------------------------------------------------------------------------------------------------------------------------------------------------------------------------------------------------------------------------------------------------------------------------------------------------------------------------------------------------------------------------------------------------------------------------------------------------------------------------------------------------------------------------------------------|---------------------------------------------------------------------------------------------------------------------------------------------------------------------------------------------------------------------------------------------------------------------------------------------------------------------------------------------------------------------------------------------------------------------------------------------------------------------------------------------------------------------------------------------------------------------------------------------------------------------------------------------------------------------------------------------------------------------------------------------------------------------------------------------------------------------------------------------------------------------------------------------------------------------------------------------------------------------------------------------------------------------------------------------------------------------------------------------------------------------------------------------------------------------------------------------------------------------------------------------------------------------------------------------------------------------------------------------------------------------------|-------------------------------------------|
| | 4738 S WABASH AVE | Owned by City - | RT-4 | 3 GRAND BOULEVARD | Partially Verified - | - |
| 17-34-306-045-0000 | 3671 S STATE ST | Owned by City - | C2-3 | 3 DOUGLAS | Unverified - | - |
| 20-16-206-026-0000 | 5605 S PERRY AVE | Owned by City - | RS-3 | 3 WASHINGTON PARK | Partially Verified - | - |
| 20-09-310-042-0000 | 5244 S LOWE AVE | Owned by City - | RS-3 | 3 NEW CITY | Unverified - | - |
| 20-03-108-030-0000 | 4005 S MICHIGAN AVE | Owned by City - | M1-3 | 3 GRAND BOULEVARD | Partially Verified - | - |
| 20-10-113-013-0000 | 4935 S WABASH AVE | Owned by City - | RT-4 | 3 GRAND BOULEVARD | Partially Verified - | - |
| 20-03-315-034-0000 | 4546 S PRAIRIE AVE | Owned by City - | RM-5 | 3 GRAND BOULEVARD | Partially Verified - Unverified - | - |
| 20-09-401-002-0000 20-03-400-024-0000 | 325 W 51ST PL 4320 S VERNON AVE | Owned by City - Owned by City - | RS-3 RM-5 | 3 FULLER PARK 3 GRAND BOULEVARD | Partially Verified - | |
| 20-16-206-004-0000 | 41 W GARFIELD BLVD | Owned by City - | RT-4 | 3 WASHINGTON PARK | Partially Verified - | |
| 20-10-312-003-0000 | 5313 S PRAIRIE AVE | Owned by City - | RM-5 | 3 WASHINGTON PARK | Partially Verified - | |
| 20-10-302-036-0000 | 5168 S INDIANA AVE | Owned by City - | RM-5 | 3 WASHINGTON PARK | Partially Verified - | - |
| 20-10-309-009-0000 | 5323 S WABASH AVE | Owned by City - | RT-4 | 3 WASHINGTON PARK | Partially Verified - | - |
| 20-10-305-020-0000 | 5118 S CALUMET AVE | Owned by City - | RM-5 | 3 WASHINGTON PARK | Partially Verified - | - |
| 17-34-323-016-0000 | 3809 S MICHIGAN AVE | Owned by City - | C1-3 | 3 DOUGLAS | Partially Verified - | - |
| 20-09-303-018-0000 | 5135 S LOWE AVE | Owned by City - | RS-3 | 3 NEW CITY | Partially Verified - | - |
| 20-09-211-051-0000 20-09-416-084-0000 | 4956 S PRINCETON AVE 315 W 53RD ST | Owned by City - Owned by City - | RS-3 RS-3 | 3 FULLER PARK 3 FULLER PARK | Unverified - Partially Verified - | - |
| 20-10-209-004-0000 | 4823 S VINCENNES AVE | Owned by City - | RM-5 | 3 GRAND BOULEVARD | Partially Verified - | _ |
| 17-34-308-012-0000 | 3665 S MICHIGAN AVE | Owned by City - | C1-3 | 3 DOUGLAS | Partially Verified - | - |
| 20-04-416-007-0000 | 4445 S PRINCETON AVE | Owned by City - | RS-3 | 3 FULLER PARK | Partially Verified - | - |
| 20-03-304-026-0000 | 4312 S CALUMET AVE | Owned by City - | RM-5 | 3 GRAND BOULEVARD | Partially Verified - | - |
| 17-34-322-017-0000 | 3827 S WABASH AVE | Owned by City - | RM-5 | 3 DOUGLAS | Unverified - | - |
| 20-04-403-020-0000 | 4322 S WENTWORTH AVE | Owned by City - | B3-1 | 3 FULLER PARK | Partially Verified - | - |
| 20-09-416-072-0000 20-03-418-019-0000 | 5442 S PRINCETON AVE 4525 S ST LAWRENCE AVE | Owned by City - | B3-2 RT-4 | 3 FULLER PARK 3 GRAND BOULEVARD | Unverified - Partially Verified - | - |
| 20-09-416-064-0000 | 5416 S PRINCETON AVE | Owned by City - Owned by City - | RS-3 | 3 FULLER PARK | Unverified - | |
| 20-03-120-020-0000 | 4226 S INDIANA AVE | Owned by City - | RM-5 | 3 GRAND BOULEVARD | Partially Verified - | - |
| 20-10-123-008-0000 | 5021 S CALUMET AVE | Owned by City - | RM-5 | 3 GRAND BOULEVARD | Partially Verified - | - |
| 20-09-218-019-0000 | 5045 S SHIELDS AVE | Owned by City - | RS-3 | 3 FULLER PARK | Unverified - | - |
| 20-10-305-042-0000 | 5232 S CALUMET AVE | Owned by City - | RM-5 | 3 WASHINGTON PARK | Partially Verified - | - |
| 17-34-320-021-0000 | 3749 S STATE ST | Owned by City - | C1-3 | 3 DOUGLAS | Unverified - | - |
| 20-10-123-006-0000 | 5017 S CALUMET AVE | Owned by City - | RM-5 | 3 GRAND BOULEVARD | Partially Verified - | - |
| 20-09-401-006-0000 | 315 W 51ST PL | Owned by City - | RS-3 | 3 FULLER PARK | Unverified - | - |
| 20-03-109-040-0000 20-09-211-002-0000 | 4050 S PRAIRIE AVE 323 W 48TH PL | Owned by City - Owned by City - | RM-5 RS-3 | 3 GRAND BOULEVARD 3 FULLER PARK | Partially Verified - Partially Verified - | - |
| 20-03-418-046-0000 | 624 E 46TH ST | Owned by City - | RT-4 | 3 GRAND BOULEVARD | Partially Verified - | - |
| 20-09-416-031-0000 | 5433 S SHIELDS AVE | Owned by City - | RS-3 | 3 FULLER PARK | Unverified - | - |
| 20-16-200-041-0000 | 5560 S SHIELDS AVE | Owned by City - | RS-3 | 3 ENGLEWOOD | Partially Verified - | - |
| 20-09-218-024-0000 | 5010 S PRINCETON AVE | Owned by City - | RS-3 | 3 FULLER PARK | Unverified - | - |
| 17-34-308-029-0000 | 3666 S INDIANA AVE | Owned by City - | C1-3 | 3 DOUGLAS | Partially Verified - | - |
| 20-09-417-016-0000 | 5343 S PRINCETON AVE | Owned by City - | RS-3 | 3 FULLER PARK | Partially Verified - | - |
| 20-16-202-055-0000 | 5540 S WELLS ST | Owned by City - | RS-3 | 3 ENGLEWOOD | Unverified - | - |
| 20-03-400-046-0000 20-09-416-085-0000 | 4311 S VERNON AVE 313 W 53RD ST | Owned by City - Owned by City - | B3-3 RS-3 | 3 GRAND BOULEVARD 3 FULLER PARK | Partially Verified - Partially Verified - | - |
| 20-03-418-016-0000 | 4517 S ST LAWRENCE AVE | Owned by City - | RT-4 | 3 GRAND BOULEVARD | Partially Verified - | - |
| 20-09-409-007-0000 | 324 W 53RD ST | Owned by City - | RS-3 | 3 FULLER PARK | Unverified - | - |
| 20-10-312-015-0000 | 5351 S PRAIRIE AVE | Owned by City - | RM-5 | 3 WASHINGTON PARK | Partially Verified - | - |
| 20-10-301-065-0000 | 5121 S WABASH AVE | Owned by City - | RT-4 | 3 WASHINGTON PARK | Partially Verified - | - |
| 20-16-200-048-0000 | 5546 S SHIELDS AVE | Owned by City - | RS-3 | 3 ENGLEWOOD | Unverified - | - |
| 20-03-421-014-0000 | 420 E 46TH PL | Owned by City - | RM-5 | 3 GRAND BOULEVARD | Unverified - | - |
| 20-10-311-013-0000 20-16-204-002-0000 | 5347 S INDIANA AVE 5525 S WENTWORTH AVE | Owned by City - Owned by City - | RM-5 RT-4 | 3 WASHINGTON PARK 3 ENGLEWOOD | Partially Verified - Unverified - | - |
| 20-03-106-031-0000 | 4030 S WABASH AVE | Owned by City - | RM-5 | 3 GRAND BOULEVARD | Partially Verified - | - |
| 20-09-318-019-0000 | 5345 S UNION AVE | Owned by City - | RS-3 | 3 NEW CITY | Unverified - | |
| 20-09-212-030-0000 | 4949 S PRINCETON AVE | Owned by City - | RS-3 | 3 FULLER PARK | Unverified - | - |
| 20-03-108-005-0000 | 4019 S MICHIGAN AVE | Owned by City - | RM-5 | 3 GRAND BOULEVARD | Unverified - | - |
| 20-04-406-049-0000 | 4420 S SHIELDS AVE | Owned by City - | RS-3 | 3 FULLER PARK | Partially Verified - | - |
| 20-09-417-059-0000 | 5364 S WELLS ST | Owned by City - | RS-3 | 3 FULLER PARK | Unverified - | - |
| 20-09-310-038-0000 17-34-322-021-0000 | 5234 S LOWE AVE 3835 S WABASH AVE | Owned by City - Owned by City - | RS-3 | 3 NEW CITY | Unverified - Unverified - | - |
| 20-10-310-040-0000 | 5334 S INDIANA AVE | Owned by City - Owned by City - | RM-5 RM-5 | 3 DOUGLAS 3 WASHINGTON PARK | Partially Verified - | |
| 20-04-222-016-0000 | 4211 S PRINCETON AVE | Owned by City - | RS-3 | 3 FULLER PARK | Partially Verified - | _ |
| 20-03-311-020-0000 | 4451 S CALUMET AVE | Owned by City - | RM-5 | 3 GRAND BOULEVARD | Partially Verified - | - |
| 20-03-120-016-0000 | 4212 S INDIANA AVE | Owned by City - | RM-5 | 3 GRAND BOULEVARD | Partially Verified - | |
| 20-10-110-028-0000 | 4850 S CALUMET AVE | Owned by City - | RM-5 | | | - |
| 20-10-312-002-0000 | | | | 3 GRAND BOULEVARD | Partially Verified - | - |
| | 5309 S PRAIRIE AVE | Owned by City - | RM-5 | 3 WASHINGTON PARK | Partially Verified - | - |
| 20-09-201-060-0000 | 5309 S PRAIRIE AVE 4760 S PRINCETON AVE | Owned by City - Owned by City - | RM-5 RS-3 | 3 WASHINGTON PARK 3 FULLER PARK | Partially Verified - Partially Verified - | - |
| 20-09-201-060-0000 20-03-311-010-0000 | 5309 S PRAIRIE AVE 4760 S PRINCETON AVE 4413 S CALUMET AVE | Owned by City - Owned by City - Owned by City - | RM-5 RS-3 RM-5 | 3 WASHINGTON PARK 3 FULLER PARK 3 GRAND BOULEVARD | Partially Verified - Partially Verified - Partially Verified - | - |
| 20-09-201-060-0000 20-03-311-010-0000 20-03-310-028-0000 | 5309 S PRAIRIE AVE 4760 S PRINCETON AVE 4413 S CALUMET AVE 4450 S CALUMET AVE | Owned by City - Owned by City - Owned by City - Owned by City - | RM-5 RS-3 RM-5 RM-5 | 3 WASHINGTON PARK 3 FULLER PARK 3 GRAND BOULEVARD 3 GRAND BOULEVARD | Partially Verified - Partially Verified - Partially Verified - Partially Verified - | - - - - - |
| 20-09-201-060-0000 20-03-311-010-0000 | 5309 S PRAIRIE AVE 4760 S PRINCETON AVE 4413 S CALUMET AVE | Owned by City - Owned by City - Owned by City - | RM-5 RS-3 RM-5 | 3 WASHINGTON PARK 3 FULLER PARK 3 GRAND BOULEVARD | Partially Verified - Partially Verified - Partially Verified - | - - - - - |
| 20-09-201-060-0000 20-03-311-010-0000 20-03-310-028-0000 20-04-443-034-0000 17-34-326-019-0000 20-10-123-023-0000 | 5309 S PRAIRIE AVE 4760 S PRINCETON AVE 4413 S CALUMET AVE 4450 S CALUMET AVE 123 W 46TH PL 3841 S GILES AVE 5029 S CALUMET AVE | Owned by City - | RM-5 RS-3 RM-5 RM-5 M1-2 RM-5 RM-5 | 3 WASHINGTON PARK 3 FULLER PARK 3 GRAND BOULEVARD 3 GRAND BOULEVARD 3 FULLER PARK 3 DOUGLAS 3 GRAND BOULEVARD | Partially Verified - | - - - - - - - |
| 20-09-201-060-0000 20-03-311-010-0000 20-03-310-028-0000 20-04-443-034-0000 17-34-326-019-0000 20-10-123-023-0000 20-09-200-021-0000 | 5309 S PRAIRIE AVE 4760 S PRINCETON AVE 4413 S CALUMET AVE 4450 S CALUMET AVE 123 W 46TH PL 3841 S GILES AVE 5029 S CALUMET AVE 4728 S SHIELDS AVE | Owned by City - | RM-5 RS-3 RM-5 RM-5 M1-2 RM-5 RM-5 RS-3 | 3 WASHINGTON PARK 3 FULLER PARK 3 GRAND BOULEVARD 3 GRAND BOULEVARD 3 FULLER PARK 3 DOUGLAS 3 GRAND BOULEVARD 3 FULLER PARK | Partially Verified - Unverified - | - - - - - - - |
| 20-09-201-060-0000 20-03-311-010-0000 20-03-310-028-0000 20-04-443-034-0000 17-34-326-019-0000 20-10-123-023-0000 20-09-200-021-0000 17-34-321-003-0000 | 5309 S PRAIRIE AVE 4760 S PRINCETON AVE 4413 S CALUMET AVE 4450 S CALUMET AVE 123 W 46TH PL 3841 S GILES AVE 5029 S CALUMET AVE 4728 S SHIELDS AVE 3807 S STATE ST | Owned by City - | RM-5 RS-3 RM-5 RM-5 M1-2 RM-5 RM-5 RS-3 C1-3 | 3 WASHINGTON PARK 3 FULLER PARK 3 GRAND BOULEVARD 3 GRAND BOULEVARD 3 FULLER PARK 3 DOUGLAS 3 GRAND BOULEVARD 3 FULLER PARK 3 DOUGLAS 4 FULLER PARK 3 DOUGLAS | Partially Verified - Unverified - Partially Verified - Partially Verified - | - - - - - - - - - |
| 20-09-201-060-0000 20-03-311-010-0000 20-03-310-028-0000 20-04-443-034-0000 17-34-326-019-0000 20-10-123-023-0000 20-09-200-021-0000 17-34-321-003-0000 20-03-418-047-0000 | 5309 S PRAIRIE AVE 4760 S PRINCETON AVE 4413 S CALUMET AVE 4450 S CALUMET AVE 123 W 46TH PL 3841 S GIES AVE 5029 S CALUMET AVE 4728 S SHIELDS AVE 3807 S STATE ST 626 E 46TH ST | Owned by City | RM-5 RS-3 RM-5 RM-5 M1-2 RM-5 RM-5 RS-3 C1-3 RT-4 | 3 WASHINGTON PARK 3 FULLER PARK 3 GRAND BOULEVARD 3 GRAND BOULEVARD 3 FULLER PARK 3 DOUGLS 3 GRAND BOULEVARD 3 FULLER PARK 3 FULLER PARK 3 DOUGLS 3 GRAND BOULEVARD 3 DOUGLS 3 GRAND BOULEVARD | Partially Verified - Unverified - Partially Verified - | - |
| 20-09-201-060-0000 20-03-311-010-0000 20-03-310-028-0000 20-04-443-034-0000 17-34-326-019-0000 20-10-123-023-0000 20-09-200-021-0000 17-34-321-003-0000 20-03-418-047-0000 20-16-204-059-0000 | 5309 S PRAIRIE AVE 4760 S PRINCETON AVE 4413 S CALUMET AVE 4450 S CALUMET AVE 123 W 46TH PL 3841 S GILES AVE 5029 S CALUMET AVE 4728 S SHIELDS AVE 3807 S STATE ST 626 E 46TH ST 5644 S LA SALLE ST | Owned by City | RM-5 RS-3 RM-5 RM-5 M1-2 RM-5 RM-5 RS-3 C1-3 RT-4 | 3 WASHINGTON PARK 3 FULLER PARK 3 GRAND BOULEVARD 3 GRAND BOULEVARD 3 FULLER PARK 3 DOUGLAS 3 GRAND BOULEVARD 3 FULLER PARK 3 DOUGLAS 3 GRAND BOULEVARD 3 GRAND BOULEVARD 3 GRAND BOULEVARD 3 GRAND BOULEVARD 3 ENGLEWOOD | Partially Verified - Unverified - Partially Verified - Partially Verified - Partially Verified - Unverified - Unverified - Unverified - | - |
| 20-09-201-060-0000 20-03-311-010-0000 20-03-310-028-0000 20-04-443-034-0000 17-34-326-019-0000 20-10-123-023-0000 20-09-200-021-0000 17-34-321-003-0000 20-03-418-047-0000 20-03-418-047-0000 20-03-414-022-0000 | 5309 S PRAIRIE AVE 4760 S PRINCETON AVE 4413 S CALUMET AVE 4450 S CALUMET AVE 123 W 46TH PL 3841 S GILES AVE 5029 S CALUMET AVE 4728 S SHIELDS AVE 3807 S STATE ST 626 E 46TH ST 5644 S LA SALLE ST 5344 S SHIELDS AVE | Owned by City - | RM-5 RS-3 RM-5 RM-5 M1-2 RM-5 RM-5 RS-3 C1-3 RT-4 B3-1 RS-3 | 3 WASHINGTON PARK 3 FULLER PARK 3 GRAND BOULEVARD 3 GRAND BOULEVARD 3 FULLER PARK 3 DOUGLAS 3 GRAND BOULEVARD 3 FULLER PARK 3 DOUGLAS 3 GRAND BOULEVARD 3 GRAND BOULEVARD 3 FULLER PARK 7 FULLER PARK 8 FULLER PARK | Partially Verified - Unverified - Partially Verified - | - |
| 20-09-201-060-0000 20-03-311-010-0000 20-03-310-028-0000 20-04-443-034-0000 17-34-326-019-0000 20-10-123-023-0000 20-09-200-021-0000 17-34-321-003-0000 20-03-418-047-0000 20-16-204-059-0000 | 5309 S PRAIRIE AVE 4760 S PRINCETON AVE 4413 S CALUMET AVE 4413 S CALUMET AVE 123 W 46TH PL 3841 S GIES AVE 5029 S CALUMET AVE 4728 S SHIELDS AVE 3807 S STATE ST 626 E 46TH ST 5644 S LA SALLE ST 5344 S SHIELDS AVE | Owned by City | RM-5 RS-3 RM-5 RM-5 M1-2 RM-5 RM-5 RS-3 C1-3 RT-4 | 3 WASHINGTON PARK 3 FULLER PARK 3 GRAND BOULEVARD 3 GRAND BOULEVARD 3 FULLER PARK 3 DOUGLAS 3 GRAND BOULEVARD 3 FULLER PARK 3 DOUGLAS 3 GRAND BOULEVARD 3 GRAND BOULEVARD 3 GRAND BOULEVARD 3 GRAND BOULEVARD 3 ENGLEWOOD | Partially Verified - Unverified - Partially Verified - Partially Verified - Unverified - Unverified - Unverified - Unverified - Unverified - Unverified - | - |
| 20-09-201-060-0000 20-03-311-010-0000 20-03-310-028-0000 20-04-443-034-0000 17-34-326-019-0000 20-09-200-021-0000 17-34-321-003-0000 20-09-200-021-0000 20-03-418-047-0000 20-16-204-059-0000 20-09-414-022-0000 20-09-416-061-0000 | 5309 S PRAIRIE AVE 4760 S PRINCETON AVE 4413 S CALUMET AVE 4450 S CALUMET AVE 123 W 46TH PL 3841 S GILES AVE 5029 S CALUMET AVE 4728 S SHIELDS AVE 3807 S STATE ST 626 E 46TH ST 5644 S LA SALLE ST 5344 S SHIELDS AVE | Owned by City - | RM-5 RS-3 RM-5 RM-5 M1-2 RM-5 RM-5 RS-3 C1-3 RT-4 B3-1 RS-3 RS-3 | 3 WASHINGTON PARK 3 FULLER PARK 3 GRAND BOULEVARD 3 GRAND BOULEVARD 3 FULLER PARK 3 DOUGLS 3 GRAND BOULEVARD 3 FULLER PARK 3 DOUGLS 3 GRAND BOULEVARD 3 ENGLEWOOD 3 FULLER PARK 3 FULLER PARK 3 FULLER PARK | Partially Verified - Unverified - Partially Verified - | - |
| 20-09-201-060-0000 20-03-311-010-0000 20-03-310-028-0000 20-04-443-034-0000 17-34-326-019-0000 20-19-20-021-0000 17-34-321-003-0000 20-09-200-021-0000 17-34-321-003-0000 20-09-416-07-0000 20-09-416-07-0000 20-09-416-061-0000 20-09-416-061-0000 | 5309 S PRAIRIE AVE 4760 S PRINCETON AVE 4413 S CALUMET AVE 4413 S CALUMET AVE 123 W 46TH PL 3841 S GILES AVE 5029 S CALUMET AVE 4728 S SHIELDS AVE 3807 S STATE ST 5644 S LA SALLE ST 5344 S SHIELDS AVE 5408 S PRINCETON AVE 5409 S SHIELDS AVE | Owned by City | RM-5 RS-3 RM-5 RM-5 M1-2 RM-5 RM-5 RS-3 C1-3 RT-4 B3-1 RS-3 RS-3 | 3 WASHINGTON PARK 3 FULLER PARK 3 GRAND BOULEVARD 3 GRAND BOULEVARD 3 FULLER PARK 3 DOUGLAS 3 GRAND BOULEVARD 3 FULLER PARK 3 DOUGLAS 3 GRAND BOULEVARD 3 GRAND BOULEVARD 3 ENGLEWOOD 3 FULLER PARK 3 FULLER PARK 3 FULLER PARK | Partially Verified - | - |
| 20-09-201-060-0000 20-03-311-010-0000 20-03-310-028-0000 20-04-443-034-0000 17-34-326-019-0000 20-10-123-023-0000 20-09-200-021-0000 17-34-321-003-0000 20-09-416-407-0000 20-16-204-059-0000 20-09-416-061-0000 20-09-416-061-0000 20-09-416-080-0000 20-15-104-010-0000 20-09-318-021-0000 | 5309 S PRAIRIE AVE 4760 S PRINCETON AVE 4413 S CALUMET AVE 4413 S CALUMET AVE 4450 S CALUMET AVE 123 W 46TH PL 3841 S GILES AVE 5029 S CALUMET AVE 4728 S SHIELDS AVE 3807 S STATE ST 5644 S LA SALLE ST 5344 S SHIELDS AVE 5409 S PRINCETON AVE 5409 S SHIELDS AVE 343 E GARFIELD BLVD 5001 S PRINCETON AVE 5349 S UNION AVE | Owned by City | RM-5 RS-3 RM-5 RM-5 RM-5 RM-5 RM-5 RS-3 C1-3 RT-4 B3-1 RS-3 RS-3 RS-3 RS-3 | 3 WASHINGTON PARK 3 FULLER PARK 3 GRAND BOULEVARD 3 GRAND BOULEVARD 3 FULLER PARK 3 DOUGLAS 3 GRAND BOULEVARD 3 FULLER PARK 3 DOUGLAS 3 GRAND BOULEVARD 3 ENGLEWOOD 3 FULLER PARK | Partially Verified - Unverified - Unverified - Unverified - | - |
| 20-09-201-060-0000 20-03-311-010-0000 20-03-310-028-0000 20-04-443-034-0000 17-34-326-019-0000 20-10-123-023-0000 20-09-200-021-0000 17-34-321-003-0000 20-03-418-047-0000 20-09-414-022-0000 20-09-416-080-0000 20-09-416-080-0000 20-09-219-001-00000 20-09-219-001-00000 20-09-219-001-00000 20-09-318-021-00000 20-09-318-021-00000 20-10-103-010-00000 | 5309 S PRAIRIE AVE 4760 S PRINCETON AVE 4413 S CALUMET AVE 4450 S CALUMET AVE 123 W 46TH PL 3841 S GIES AVE 5029 S CALUMET AVE 4728 S SHIELDS AVE 3807 S STATE ST 626 E 46TH ST 5644 S LA SALLE ST 5344 S SHIELDS AVE 5408 S PRINCETON AVE 5409 S SHIELDS AVE 343 E GARFIELD BLVD 5001 S PRINCETON AVE 5494 S UNION AVE 4741 S INDIANA AVE | Owned by City | RM-5 RS-3 RM-5 RM-5 RM-5 RM-5 RM-5 RS-3 RT-4 B3-1 RS-3 RS-3 RS-3 RS-3 RS-3 RS-3 RS-3 RS-3 | 3 WASHINGTON PARK 3 FULLER PARK 3 GRAND BOULEVARD 3 GRAND BOULEVARD 3 FULLER PARK 3 DOUGLAS 3 GRAND BOULEVARD 3 FULLER PARK 3 DOUGLAS 3 GRAND BOULEVARD 3 FULLER PARK 3 DOUGLAS 4 ENGLEWOOD 5 FULLER PARK 5 FULLER PARK 5 FULLER PARK 6 WASHINGTON PARK 7 FULLER PARK 7 FULLER PARK 8 FULLER PARK 9 FULLER PARK 1 FULLER PARK 1 FULLER PARK 1 FULLER PARK 2 FULLER PARK 3 WASHINGTON PARK 3 NEW CITY 3 GRAND BOULEVARD | Partially Verified - Unverified - Partially Verified - Unverified - Partially Verified - Unverified - Unverified - Unverified - Unverified - Unverified - Unverified - | - - - - - |
| 20-09-201-060-0000 20-03-311-0110-0000 20-03-311-0110-0000 20-04-443-034-0000 17-34-326-019-0000 20-09-200-021-0000 17-34-321-003-0000 20-09-200-021-0000 20-03-418-047-0000 20-16-204-059-0000 20-09-416-061-0000 20-09-416-080-0000 20-09-318-021-0000 20-09-318-021-0000 20-09-318-021-0000 20-09-318-021-0000 20-09-318-021-0000 20-09-222-060-0000 | 5309 S PRAIRIE AVE 4760 S PRINCETON AVE 4413 S CALUMET AVE 4413 S CALUMET AVE 4450 S CALUMET AVE 123 W 46TH PL 3841 S GIES AVE 5029 S CALUMET AVE 4728 S SHIELDS AVE 3807 S STATE ST 626 E 46TH ST 5644 S LA SALLE ST 5448 S PRINCETON AVE 5409 S SHIELDS AVE 4308 S PRINCETON AVE 5409 S SHIELDS AVE 343 E GARFIELD BLVD 5001 S PRINCETON AVE 5349 S UNION AVE 4741 S INDIANA AVE 4721 SINDIANA AVE | Owned by City | RM-5 RS-3 RM-5 RM-5 RM-5 RM-5 RM-5 RS-3 C1-3 RT-4 B3-1 RS-3 RS-3 RS-3 RS-3 RS-3 RS-3 RS-3 RS-3 | 3 WASHINGTON PARK 3 FULLER PARK 3 GRAND BOULEVARD 3 GRAND BOULEVARD 3 FULLER PARK 3 DOUGLAS 3 GRAND BOULEVARD 3 FULLER PARK 3 DOUGLAS 3 GRAND BOULEVARD 3 GRAND BOULEVARD 3 ENGLEWOOD 4 FULLER PARK 3 FULLER PARK 3 FULLER PARK 3 WASHINGTON PARK 3 FULLER PARK 3 INSTANTON PARK 3 FULLER PARK 3 GRAND BOULEVARD 3 FULLER PARK | Partially Verified - Unverified - | - |
| 20-09-201-060-0000 20-03-311-010-0000 20-03-310-028-0000 20-04-443-034-0000 17-34-326-019-0000 20-10-123-023-0000 20-09-200-021-0000 17-34-321-003-0000 20-09-210-0000 20-09-416-040-0000 20-09-416-061-0000 20-09-416-080-0000 20-15-104-010-0000 20-09-318-021-0000 20-09-318-021-0000 20-10-103-010-0000 20-09-212-006-00000 20-09-212-006-00000 20-09-212-006-00000 | 5309 S PRAIRIE AVE 4760 S PRINCETON AVE 4413 S CALUMET AVE 4413 S CALUMET AVE 123 W 46TH PL 123 W 46TH PL 5029 S CALUMET AVE 5029 S CALUMET AVE 3807 S STATE ST 626 E 46TH ST 5444 S S HEILDS AVE 5408 S PRINCETON AVE 5408 S PRINCETON AVE 5408 S PRINCETON AVE 5418 E GARFIELD BLVD 5001 S PRINCETON AVE 5424 S UNION AVE 4741 S INDIANA AVE 4224 S WELLS ST 317 W 48TH PL | Owned by City | RM-5 RS-3 RM-5 RM-5 RM-5 RM-5 RM-5 RS-3 RT-4 B3-1 RS-3 RS-3 RS-3 RS-3 RS-3 RS-3 RS-3 RS-3 | 3 WASHINGTON PARK 3 FULLER PARK 3 GRAND BOULEVARD 3 GRAND BOULEVARD 3 GRAND BOULEVARD 3 FULLER PARK 3 DOUGLAS 3 GRAND BOULEVARD 3 FULLER PARK 3 DOUGLAS 3 GRAND BOULEVARD 3 GRAND BOULEVARD 3 FULLER PARK 4 FULLER PARK 5 FULLER PARK 5 FULLER PARK 7 FULLER PARK 8 FULLER PARK 9 FULLER PARK 1 FULLER PARK 1 FULLER PARK 1 FULLER PARK 1 FULLER PARK 2 FULLER PARK 3 FULLER PARK 3 FULLER PARK 4 FULLER PARK 5 FULLER PARK 5 FULLER PARK 6 FULLER PARK 7 FULLER PARK | Partially Verified - Unverified - Unverified - Unverified - Unverified - Unverified - Partially Verified - | - - - - - |
| 20-09-201-060-0000 20-03-311-0110-0000 20-03-311-0110-0000 20-04-443-034-0000 17-34-326-019-0000 20-09-200-021-0000 17-34-321-003-0000 20-09-200-021-0000 20-03-418-047-0000 20-16-204-059-0000 20-09-416-061-0000 20-09-416-080-0000 20-09-318-021-0000 20-09-318-021-0000 20-09-318-021-0000 20-09-318-021-0000 20-09-318-021-0000 20-09-222-060-0000 | 5309 S PRAIRIE AVE 4760 S PRINCETON AVE 4413 S CALUMET AVE 4413 S CALUMET AVE 4450 S CALUMET AVE 123 W 46TH PL 3841 S GIES AVE 5029 S CALUMET AVE 4728 S SHIELDS AVE 3807 S STATE ST 626 E 46TH ST 5644 S LA SALLE ST 5448 S PRINCETON AVE 5409 S SHIELDS AVE 4308 S PRINCETON AVE 5409 S SHIELDS AVE 343 E GARFIELD BLVD 5001 S PRINCETON AVE 5349 S UNION AVE 4741 S INDIANA AVE 4721 SINDIANA AVE | Owned by City | RM-5 RS-3 RM-5 RM-5 RM-5 RM-5 RM-5 RS-3 C1-3 RT-4 B3-1 RS-3 RS-3 RS-3 RS-3 RS-3 RS-3 RS-3 RS-3 | 3 WASHINGTON PARK 3 FULLER PARK 3 GRAND BOULEVARD 3 GRAND BOULEVARD 3 FULLER PARK 3 DOUGLAS 3 GRAND BOULEVARD 3 FULLER PARK 3 DOUGLAS 3 GRAND BOULEVARD 3 GRAND BOULEVARD 3 ENGLEWOOD 4 FULLER PARK 3 FULLER PARK 3 FULLER PARK 3 WASHINGTON PARK 3 FULLER PARK 3 INSTANTON PARK 3 FULLER PARK 3 GRAND BOULEVARD 3 FULLER PARK | Partially Verified - Unverified - | - - - - - |
| 20-09-201-060-0000 20-03-311-010-0000 20-03-311-010-0000 20-04-443-034-0000 17-34-326-019-0000 20-09-200-021-0000 20-09-200-021-0000 20-03-418-047-0000 20-03-418-047-0000 20-09-414-042-00000 20-09-414-040-0000 20-09-416-061-0000 20-09-318-021-0000 20-09-318-021-0000 20-09-318-021-0000 20-09-318-021-0000 20-09-318-021-0000 20-09-318-021-0000 20-09-318-021-0000 20-09-219-001-0000 20-09-219-001-0000 20-09-219-001-0000 20-09-211-004-0000 20-09-211-004-0000 | 5309 S PRAIRIE AVE 4760 S PRINCETON AVE 4431 S CALUMET AVE 4430 S CALUMET AVE 123 W 46TH PL 3841 S GIES AVE 5029 S CALUMET AVE 4728 S SHIELDS AVE 3807 S STATE ST 626 E 46TH ST 5644 S LA SALLE ST 5344 S SHIELDS AVE 5408 S PRINCETON AVE 5408 S PRINCETON AVE 5409 S SHIELDS AVE 343 E GARFIELD BLVD 5001 S PRINCETON AVE 5471 S VINION AVE 4741 S INDIANN AVE 4742 S WELLS ST 317 W 48TH PL 1718 S DEARBORN ST | Owned by City | RM-5 RS-3 RM-5 RM-5 RM-5 RM-5 RM-5 RS-3 RT-4 B3-1 RS-3 RS-3 RS-3 RS-3 RS-3 RS-3 RS-3 RS-3 | 3 WASHINGTON PARK 3 FULLER PARK 3 GRAND BOULEVARD 3 GRAND BOULEVARD 3 FULLER PARK 3 DOUGLAS 3 GRAND BOULEVARD 3 FULLER PARK 3 DOUGLAS 3 GRAND BOULEVARD 3 FULLER PARK 4 FULLER PARK 5 FULLER PARK 5 FULLER PARK 6 FULLER PARK 7 FULLER PARK 7 FULLER PARK 8 FULLER PARK 9 FULLER PARK 1 FULLER PARK 1 FULLER PARK 2 FULLER PARK 3 FULLER PARK 3 FULLER PARK 3 NEW CITY 3 GRAND BOULEVARD 4 FULLER PARK 5 FULLER PARK 6 FULLER PARK 7 FULLER PARK | Partially Verified - Unverified - Partially Verified - Unverified - Partially Verified - Unverified - | - - - - - |
| 20-92-201-060-0000 20-03-311-0110-0000 20-03-311-0110-0000 20-04-443-034-0000 17-34-326-019-0000 20-09-200-021-0000 20-09-200-021-0000 20-03-418-047-0000 20-03-418-047-0000 20-03-416-061-0000 20-09-416-061-0000 20-09-416-061-0000 20-09-318-021-0000 20-09-318-021-0000 20-09-318-021-0000 20-09-318-021-0000 20-09-318-021-0000 20-09-318-021-0000 20-09-318-021-0000 20-09-318-021-0000 20-09-318-021-0000 20-09-318-021-0000 20-09-318-021-0000 | 5309 S PRAIRIE AVE 4760 S PRINCETON AVE 4413 S CALUMET AVE 4450 S CALUMET AVE 123 W 46TH PL 3841 S GIES AVE 5029 S CALUMET AVE 4728 S SHIELDS AVE 3807 S STATE ST 626 E 46TH ST 5644 S LA SALLE ST 5344 S SHIELDS AVE 5408 S PRINCETON AVE 5408 S PRINCETON AVE 5409 S SHIELDS AVE 343 E GARFIELD BLVD 5001 S PRINCETON AVE 4741 S INDIANA AVE 4741 S INDIANA AVE 4224 S WELLS ST 317 W 48TH PL 1718 S DEARBORN ST 442 E 43RD ST 5009 S SHIELDS AVE 5006 S PRINCETON AVE | Owned by City | RM-5 RS-3 RM-5 RM-5 RM-5 RM-5 RM-5 RS-3 RT-4 B3-1 RS-3 RS-3 RS-3 RS-3 RS-3 RS-3 RS-3 RS-3 | 3 WASHINGTON PARK 3 FULLER PARK 3 GRAND BOULEVARD 3 GRAND BOULEVARD 3 FULLER PARK 3 DOUGLAS 3 GRAND BOULEVARD 3 FULLER PARK 3 DOUGLAS 3 GRAND BOULEVARD 3 FULLER PARK 3 NEW CITY 3 GRAND BOULEVARD 4 FULLER PARK 3 NEW CITY 3 GRAND BOULEVARD 4 FULLER PARK 3 FULLER PARK | Partially Verified - Unverified - Partially Verified - Unverified - Partially Verified - Unverified - Unverified - Unverified - Partially Verified - Unverified - | - - - - - |
| 20-9-201-060-0000 20-03-311-011-0000 20-03-311-011-0000 20-03-443-034-0000 17-34-326-019-0000 20-09-200-021-0000 17-34-321-003-0000 20-09-200-021-0000 20-09-414-022-0000 20-09-414-080-0000 20-09-416-061-0000 20-09-318-021-0000 20-09-318-021-0000 20-09-318-021-0000 20-09-219-001-0000 20-09-219-001-0000 20-09-219-001-0000 20-09-218-022-0000 20-09-218-0000 20-09-218-0000 20-09-218-0000 20-09-218-0000 20-09-218-0000 20-09-218-0000 20-09-218-00000 20-09-218-0000 | 5309 S PRAIRIE AVE 4760 S PRINCETON AVE 4413 S CALUMET AVE 4413 S CALUMET AVE 4450 S CALUMET AVE 123 W 46TH PL 3841 S GIES AVE 5029 S CALUMET AVE 5029 S CALUMET AVE 4728 S SHIELDS AVE 3807 S STATE ST 626 E 46TH ST 5644 S LA SALLE ST 5344 S SHIELDS AVE 5408 S PRINCETON AVE 5409 S SHIELDS AVE 343 E GARFIELD BLVD 5001 S PRINCETON AVE 5349 S UNION AVE 4741 S INDIANA AVE 4224 S WELLS ST 317 W 48TH PL 1718 S DEARBORN ST 442 E 43RD ST 5009 S SHIELDS AVE 5016 S PRINCETON AVE 5016 S SHIELDS AVE | Owned by City | RM-5 RS-3 RM-5 RM-5 RM-5 RM-5 RM-5 RS-3 RT-4 B3-1 RS-3 RS-3 RS-3 RS-3 RS-3 RS-3 RS-3 RS-3 | 3 WASHINGTON PARK 3 FULLER PARK 3 GRAND BOULEVARD 3 GRAND BOULEVARD 3 FULLER PARK 3 DOUGLAS 3 GRAND BOULEVARD 3 FULLER PARK 3 DOUGLAS 3 GRAND BOULEVARD 3 ENGLEWOOD 3 FULLER PARK 3 FULLER PARK 3 FULLER PARK 3 FULLER PARK 3 WASHINGTON PARK 5 FULLER PARK 3 INGER SOUTH SIDE 5 GRAND BOULEVARD 6 GRAND BOULEVARD 7 FULLER PARK 8 FULLER PARK 9 FULLER PARK 9 FULLER PARK 9 FULLER PARK 1 FULLER PARK 1 FULLER PARK 1 FULLER PARK 2 FULLER PARK 3 FULLER PARK 3 FULLER PARK 3 FULLER PARK 4 FULLER PARK 5 FULLER PARK 5 FULLER PARK 6 FULLER PARK 7 FULLER PARK | Partially Verified - Unverified - Unverified - Unverified - Unverified - Partially Verified - Partially Verified - Unverified - | - - - - - |
| 20-09-201-060-0000 20-03-311-010-0000 20-03-311-010-0000 20-03-311-0028-0000 20-04-443-034-0000 17-34-326-019-0000 20-19-200-021-0000 17-34-321-003-0000 20-09-200-021-0000 20-09-414-047-0000 20-09-416-061-0000 20-09-416-061-0000 20-09-416-080-0000 20-15-104-010-0000 20-09-318-021-0000 20-09-218-001-0000 20-09-218-001-0000 20-09-218-001-0000 20-09-218-004-022-009000 20-09-218-004-0000 20-09-218-004-0000 20-09-218-004-0000 20-09-218-004-0000 20-09-218-004-0000 20-09-218-004-0000 20-09-218-004-0000 20-09-218-004-0000 20-09-218-004-0000 20-09-218-004-0000 20-09-218-004-0000 20-09-218-004-0000 20-09-218-004-0000 20-09-218-004-0000 20-09-218-004-0000 20-09-218-004-0000 | 5309 S PRAIRIE AVE 4760 S PRINCETON AVE 4413 S CALUMET AVE 4430 S CALUMET AVE 123 W 46TH PL 3841 S GILES AVE 5029 S CALUMET AVE 4728 S SHIELDS AVE 3807 S STATE ST 626 E 46TH ST 5344 S SHIELDS AVE 5408 S PRINCETON AVE 5408 S PRINCETON AVE 5409 S SHIELDS AVE 343 E GARFIELD BLVD 5001 S PRINCETON AVE 4741 S INDIANA AVE 4224 S WELLS ST 317 W 48TH PL 1718 S DEARBORN ST 442 E 43RD ST 5009 S SHIELDS AVE 5016 S PRINCETON AVE 5316 S PRINCETON AVE 5316 S WELLS ST 317 W 48TH PL 1718 S DEARBORN ST 442 E 43RD ST 5009 S SHIELDS AVE 5016 S PRINCETON AVE 5314 S WABASH AVE 5314 S WABASH AVE | Owned by City | RM-5 RS-3 RM-5 RM-5 RM-5 RM-5 RS-3 C1-3 RT-4 B3-1 RS-3 RS-3 RS-3 RS-3 RS-3 RS-3 RM-5 RS-3 RS-3 RS-3 RS-3 RS-3 RS-3 RS-3 RS-3 | 3 WASHINGTON PARK 3 FULLER PARK 3 GRAND BOULEVARD 3 FULLER PARK 3 DOUGLAS 3 GRAND BOULEVARD 3 FULLER PARK 3 FULLER PARK 3 FULLER PARK 3 WASHINGTON PARK 3 FULLER PARK 3 NEW CITT 3 GRAND BOULEVARD 3 FULLER PARK 3 NEW CITT 3 GRAND BOULEVARD 4 FULLER PARK 5 FULLER PARK 5 FULLER PARK 6 FULLER PARK 7 FULLER PARK 7 FULLER PARK 8 FULLER PARK 9 FULLER PARK 9 FULLER PARK 1 FULLER PARK 2 FULLER PARK 3 FULLER PARK | Partially Verified - Unverified - Unverified - Unverified - Partially Verified - Unverified - | - - - - - |
| 20-9-201-060-0000 20-03-311-0110-0000 20-03-311-0110-0000 20-04-443-034-0000 17-34-326-019-0000 20-09-200-021-0000 20-09-200-021-0000 20-09-414-022-0000 20-09-414-040-0000 20-09-414-040-0000 20-09-418-047-0000 20-09-418-047-0000 20-09-318-021-0000 20-09-318-021-0000 20-09-318-021-0000 20-09-318-021-0000 20-09-219-001-0000 20-09-219-001-0000 20-09-219-001-0000 20-09-219-001-0000 20-09-219-001-0000 20-09-219-001-0000 20-09-219-001-0000 20-09-219-001-0000 20-09-219-001-0000 20-09-219-001-0000 20-09-218-027-0000 20-09-218-027-0000 20-09-218-027-0000 20-09-218-027-0000 20-09-218-027-0000 20-09-218-027-0000 20-09-417-053-0000 20-09-417-053-0000 20-09-417-053-0000 | 5309 S PRAIRIE AVE 4760 S PRINCETON AVE 4413 S CALUMET AVE 4450 S CALUMET AVE 123 W 46TH PL 3841 S GIES AVE 5029 S CALUMET AVE 4728 S SHIELDS AVE 3807 S STATE ST 626 E 46TH ST 5644 S LA SALLE ST 5344 S SHIELDS AVE 5408 S PRINCETON AVE 5408 S PRINCETON AVE 5409 S SHIELDS AVE 343 E GARFIELD BLVD 5001 S PRINCETON AVE 4741 S INDIANA AVE 4741 S INDIANA AVE 4724 S WELLS ST 317 W 48TH PL 1718 S DEARBORN ST 442 E 43RD ST 5009 S SHIELDS AVE 5016 S PRINCETON AVE 5314 S WABASH AVE 5314 S WABLS ST 5009 S SHIELDS AVE 5016 S PRINCETON AVE 5314 S WABASH AVE | Owned by City | RM-5 RS-3 RM-5 RM-5 RM-5 RM-5 RM-5 RS-3 RT-4 B3-1 RS-3 RS-3 RS-3 RS-3 RS-3 RS-3 RS-3 RS-3 | 3 WASHINGTON PARK 3 FULLER PARK 3 GRAND BOULEVARD 3 GRAND BOULEVARD 3 FULLER PARK 3 DOUGLAS 3 GRAND BOULEVARD 3 FULLER PARK 3 DOUGLAS 3 GRAND BOULEVARD 3 FULLER PARK 3 NEW CITY 3 GRAND BOULEVARD 4 FULLER PARK 3 NEW CITY 3 GRAND BOULEVARD 4 FULLER PARK 3 FULLER PARK 3 FULLER PARK 4 FULLER PARK 5 FULLER PARK 5 FULLER PARK 6 FULLER PARK 7 FULLER PARK | Partially Verified - Unverified - Partially Verified - Unverified - Partially Verified - Unverified - | - - - - - |
| 20-9-201-060-0000 20-03-311-011-0000 20-03-311-011-0000 20-03-410-028-0000 20-04-443-034-0000 17-34-326-019-0000 20-09-200-021-0000 17-34-321-003-0000 20-09-200-021-0000 20-09-416-061-0000 20-09-416-061-0000 20-09-416-061-0000 20-09-318-021-0000 20-09-318-021-0000 20-09-219-001-0000 20-09-219-001-0000 20-09-218-027-0000 20-09-218-027-0000 20-09-218-0000 20-09-218-0000 20-09-218-0000 20-09-218-0000 20-09-218-0000 20-09-218-0000 20-09-218-00000 20-09-218-0000 20-09-218-0000 20-09-218-0000 20-09-218-0000 20-09-218-0000 20-09-218-0000 20-09-218-0000 20-09-218-0000 20-09-218-0000 20-09-417-053-0000 20-09-417-053-0000 20-09-417-053-0000 | 5309 S PRAIRIE AVE 4760 S PRINCETON AVE 4413 S CALUMET AVE 4413 S CALUMET AVE 4450 S CALUMET AVE 123 W 46TH PL 3841 S GIES AVE 5029 S CALUMET AVE 5029 S CALUMET AVE 4728 S SHIELDS AVE 3807 S STATE ST 626 E 46TH ST 5644 S LA SALLE ST 5344 S SHIELDS AVE 5408 S PRINCETON AVE 5409 S SHIELDS AVE 343 E GARFIELD BLVD 5001 S PRINCETON AVE 5349 S UNION AVE 4741 S INDIANA AVE 4224 S WELLS ST 317 W 48TH PL 1718 S DEARBORN ST 442 E 43RD ST 5009 S SHIELDS AVE 3549 S SHIELDS AVE 3541 S WABRABORN ST 442 E 43RD ST 5009 S SHIELDS AVE 5344 S WELLS ST 3144 S WELLS ST 3154 S WABASH AVE 3544 S WELLS ST 3443 S STEWART AVE 4433 S STEWART AVE 4624 S ST LAWRENCE AVE | Owned by City | RM-5 RS-3 RM-5 RM-5 RM-5 RM-5 RM-5 RM-5 RM-5 RS-3 RT-4 B3-1 RS-3 RS-3 RS-3 RS-3 RS-3 RS-3 RS-3 RS-3 | 3 WASHINGTON PARK 3 FULLER PARK 3 GRAND BOULEVARD 3 GRAND BOULEVARD 3 FULLER PARK 3 DOUGLAS 3 GRAND BOULEVARD 3 FULLER PARK 3 DOUGLAS 3 GRAND BOULEVARD 3 ENGLEWOOD 5 FULLER PARK 3 FULLER PARK 3 FULLER PARK 3 FULLER PARK 3 FULLER PARK 4 FULLER PARK 5 FULLER PARK 7 FULLER PARK 7 FULLER PARK 8 FULLER PARK 9 GRAND BOULEVARD 1 GRAND BOULEVARD 1 GRAND BOULEVARD 1 FULLER PARK 3 FULLER PARK 5 FULLER PARK 6 FULLER PARK 7 FULLER PARK | Partially Verified - Unverified - Unverified - Unverified - Unverified - Partially Verified - Unverified - Unverified - Partially Verified - Unverified - | - - - - - |
| 20-9-201-060-0000 20-03-311-0110-0000 20-03-311-0110-0000 20-04-443-034-0000 17-34-326-019-0000 20-09-200-021-0000 20-09-200-021-0000 20-09-414-022-0000 20-09-414-040-0000 20-09-414-040-0000 20-09-418-047-0000 20-09-418-047-0000 20-09-318-021-0000 20-09-318-021-0000 20-09-318-021-0000 20-09-318-021-0000 20-09-219-001-0000 20-09-219-001-0000 20-09-219-001-0000 20-09-219-001-0000 20-09-219-001-0000 20-09-219-001-0000 20-09-219-001-0000 20-09-219-001-0000 20-09-219-001-0000 20-09-219-001-0000 20-09-218-027-0000 20-09-218-027-0000 20-09-218-027-0000 20-09-218-027-0000 20-09-218-027-0000 20-09-218-027-0000 20-09-417-053-0000 20-09-417-053-0000 20-09-417-053-0000 | 5309 S PRAIRIE AVE 4760 S PRINCETON AVE 4413 S CALUMET AVE 4450 S CALUMET AVE 123 W 46TH PL 3841 S GIES AVE 5029 S CALUMET AVE 4728 S SHIELDS AVE 3807 S STATE ST 626 E 46TH ST 5644 S LA SALLE ST 5344 S SHIELDS AVE 5408 S PRINCETON AVE 5408 S PRINCETON AVE 5409 S SHIELDS AVE 343 E GARFIELD BLVD 5001 S PRINCETON AVE 4741 S INDIANA AVE 4741 S INDIANA AVE 4724 S WELLS ST 317 W 48TH PL 1718 S DEARBORN ST 442 E 43RD ST 5009 S SHIELDS AVE 5016 S PRINCETON AVE 5314 S WABASH AVE 5314 S WABLS ST 5009 S SHIELDS AVE 5016 S PRINCETON AVE 5314 S WABASH AVE | Owned by City | RM-5 RS-3 RM-5 RM-5 RM-5 RM-5 RM-5 RS-3 RT-4 B3-1 RS-3 RS-3 RS-3 RS-3 RS-3 RS-3 RS-3 RS-3 | 3 WASHINGTON PARK 3 FULLER PARK 3 GRAND BOULEVARD 3 GRAND BOULEVARD 3 FULLER PARK 3 DOUGLAS 3 GRAND BOULEVARD 3 FULLER PARK 3 DOUGLAS 3 GRAND BOULEVARD 3 FULLER PARK 3 NEW CITY 3 GRAND BOULEVARD 4 FULLER PARK 3 NEW CITY 3 GRAND BOULEVARD 4 FULLER PARK 3 FULLER PARK 3 FULLER PARK 4 FULLER PARK 5 FULLER PARK 5 FULLER PARK 6 FULLER PARK 7 FULLER PARK | Partially Verified - Unverified - Partially Verified - Unverified - Partially Verified - Unverified - | - - - - - |
| 20-09-201-060-0000 20-03-311-010-0000 20-03-311-010-0000 20-03-311-0028-0000 20-04-443-034-0000 17-34-326-019-0000 20-19-200-021-0000 17-34-321-003-0000 20-09-200-021-0000 20-09-414-022-0000 20-09-416-061-0000 20-09-416-061-0000 20-09-416-080-0000 20-103-010-0000 20-09-218-001-0000 20-09-218-001-0000 20-09-218-001-0000 20-09-218-004-022-0000 20-09-218-004-0000 20-09-218-004-0000 20-09-218-004-0000 20-09-218-004-0000 20-09-218-004-0000 20-09-218-004-0000 20-09-417-053-0000 20-09-417-053-0000 20-09-417-053-0000 20-09-417-052-0000 | 5309 S PRAIRIE AVE 4760 S PRINCETON AVE 4413 S CALUMET AVE 4430 S CALUMET AVE 123 W 46TH PL 3841 S GILES AVE 5029 S CALUMET AVE 4728 S SHIELDS AVE 3807 S STATE ST 626 E 46TH ST 5444 S LA SALLE ST 5344 S SHIELDS AVE 5408 S PRINCETON AVE 5408 S PRINCETON AVE 5409 S SHIELDS AVE 343 E GARFIELD BLVD 5001 S PRINCETON AVE 4741 S INDIANA AVE 4224 S WELLS ST 317 W 48TH PL 1718 S DEARBORN ST 442 E 43RD ST 5009 S SHIELDS AVE 5016 S PRINCETON AVE 5314 S WABASH AVE 5344 S WELLS ST 4438 S STEWART AVE 4624 S ST LAWRENCE AVE 5413 S PRINCETON AVE 5344 S WELLS ST 4438 S STEWART AVE 4624 S ST LAWRENCE AVE 5415 S PRINCETON AVE | Owned by City | RM-5 RS-3 RM-5 RM-5 RM-5 RM-5 RM-5 RS-3 RT-4 RS-3 RS-3 RS-3 RS-3 RS-3 RS-3 RS-3 RS-3 | 3 WASHINGTON PARK 3 FULLER PARK 3 GRAND BOULEVARD 3 GRAND BOULEVARD 3 FOR AND BOULEVARD 3 FULLER PARK 3 DOUGLAS 3 GRAND BOULEVARD 3 FULLER PARK 3 DOUGLAS 3 GRAND BOULEVARD 3 FULLER PARK 3 NEW CITY 3 GRAND BOULEVARD 3 FULLER PARK 3 NEW CITY 3 GRAND BOULEVARD 3 FULLER PARK 4 FULLER PARK 5 FULLER PARK 6 FULLER PARK 7 FULLER PARK 8 FULLER PARK 9 FULLER PARK | Partially Verified - Unverified - Unverified - Unverified - Unverified - Partially Verified - Unverified - Unverified - Unverified - Partially Verified - Unverified - | - - - - - |
| 20-92-201-060-0000 20-03-311-0110-0000 20-03-311-0110-0000 20-04-443-034-0000 17-34-326-019-0000 20-09-200-021-0000 20-09-200-021-0000 20-09-414-022-0000 20-09-414-0402-0000 20-09-414-040-0000 20-09-416-061-0000 20-09-318-021-0000 20-09-318-021-0000 20-09-318-021-0000 20-09-318-021-0000 20-09-318-021-0000 20-09-219-001-0000 20-09-219-001-0000 20-09-219-001-0000 20-09-218-00000 20-09-218-00000 20-09-218-00000 20-09-218-00000 20-09-218-00000 20-09-218-00000 20-09-218-00000 20-09-218-00000 20-09-417-053-00000 20-09-417-053-00000 20-09-417-053-00000 20-09-417-028-00000 20-09-417-028-00000 20-09-417-028-00000 20-09-417-028-00000 20-09-417-028-00000 20-09-417-028-00000 20-09-417-028-00000 20-09-417-028-00000 20-09-417-028-00000 | 5309 S PRAIRIE AVE 4760 S PRINCETON AVE 4413 S CALUMET AVE 4430 S CALUMET AVE 123 W 46TH PL 5029 S CALUMET AVE 5029 S CALUMET AVE 5029 S CALUMET AVE 5039 S CALUMET AVE 5048 S SHIELDS AVE 5048 S SHELDS AVE 5048 S PRINCETON AVE 5408 S PRINCETON AVE 5408 S PRINCETON AVE 5409 S SHELDS AVE 5010 S PRINCETON AVE 5401 S PRINCETON AVE 5401 S PRINCETON AVE 5402 S SHELDS AVE 5403 S SHELDS AVE 5403 S SHELDS AVE 5403 S PRINCETON AVE 5404 S WELLS ST 517 W 48TH PL 1718 S DEARBORN ST 442 E 43RD ST 5009 S SHELDS AVE 5016 S PRINCETON AVE 5314 S WABASH AVE 5314 S WABASH AVE 5314 S WABASH AVE 5314 S TLAWRENCE AVE 5411 S PRINCETON AVE 5526 S PERRY AVE 4525 E 4STH PL | Owned by City | RM-5 RS-3 RM-5 RM-5 RM-5 RM-5 RM-5 RM-5 RM-5 RS-3 RT-4 B3-1 RS-3 RS-3 RS-3 RS-3 RS-3 RS-3 RS-3 RS-3 | 3 WASHINGTON PARK 3 FULLER PARK 3 GRAND BOULEVARD 3 GRAND BOULEVARD 3 GRAND BOULEVARD 3 FULLER PARK 3 DOUGLAS 3 GRAND BOULEVARD 3 FULLER PARK 3 DOUGLAS 3 GRAND BOULEVARD 3 FULLER PARK 3 FULLER PARK 3 FULLER PARK 3 FULLER PARK 3 WASHINGTON PARK 3 FULLER PARK 3 NEW CITY 3 GRAND BOULEVARD 3 FULLER PARK 3 NEW CITY 3 GRAND BOULEVARD 3 FULLER PARK 3 FULLER PARK 4 FULLER PARK 5 FULLER PARK 5 FULLER PARK 6 FULLER PARK 7 FULLER PARK 8 FULLER PARK 9 FULLER PARK | Partially Verified - Unverified - Unverified - Unverified - Unverified - Unverified - Partially Verified - Unverified - Partially Verified - Unverified - Partially Verified - | - - - - - |
| 20-92-201-060-0000 20-03-311-0110-0000 20-03-311-0110-0000 20-04-443-034-0000 17-34-326-019-0000 20-09-200-021-0000 20-09-200-021-0000 20-09-418-047-0000 20-09-414-022-0000 20-09-416-061-0000 20-09-416-061-0000 20-09-416-061-0000 20-09-318-021-0000 20-09-318-021-0000 20-09-318-021-0000 20-09-318-021-0000 20-09-318-021-0000 20-09-219-001-0000 20-09-219-001-0000 20-09-218-00000 20-09-218-00000 20-09-218-00000 20-09-218-00000 20-09-218-00000 20-09-417-053-00000 20-09-417-053-00000 20-09-417-053-00000 20-09-417-053-00000 20-09-417-053-00000 20-09-417-053-00000 20-09-417-053-00000 20-09-417-053-00000 20-09-417-053-00000 20-09-417-053-00000 20-09-417-053-00000 20-09-417-053-00000 20-09-417-053-00000 20-09-417-053-00000 20-09-417-053-00000 20-09-417-053-00000 20-09-417-053-00000 20-09-417-053-00000 20-09-417-053-00000 20-09-212-035-00000 20-09-212-035-00000 | 5309 S PRAIRIE AVE 4760 S PRINCETON AVE 4413 S CALUMET AVE 4450 S CALUMET AVE 123 W 46TH PL 3841 S GIES AVE 5029 S CALUMET AVE 4728 S SHIELDS AVE 3807 S STATE ST 626 E 46TH ST 5644 S LA SALLE ST 5344 S SHIELDS AVE 5408 S PRINCETON AVE 5408 S PRINCETON AVE 5409 S SHIELDS AVE 343 E GARFIELD BLVD 5001 S PRINCETON AVE 5415 S PRINCETON AVE 5424 S WELLS ST 317 W 48TH PL 1718 S DEARBORN ST 442 E 43RD ST 5009 S SHIELDS AVE 5016 S PRINCETON AVE 5344 S WELLS ST 4438 S ST EVENET AVE 4624 S ST LAWRENCE AVE 5443 S ST EVENET AVE 4624 S ST LAWRENCE AVE 5411 S PRINCETON AVE 5526 S PERRY AVE 425 E 45TH PL 4951 S PRINCETON AVE 5526 S PERRY AVE 4626 S S A SALLE ST | Owned by City | RM-5 RS-3 RM-5 RM-5 RM-5 RM-5 RM-5 RM-5 RM-5 RS-3 RT-4 B3-1 RS-3 RS-3 RS-3 RS-3 RS-3 RS-3 RS-3 RS-3 | 3 WASHINGTON PARK 3 FULLER PARK 3 GRAND BOULEVARD 3 GRAND BOULEVARD 3 FOR BOULEVARD 3 FULLER PARK 3 DOUGLAS 3 GRAND BOULEVARD 3 FULLER PARK 3 DOUGLAS 3 GRAND BOULEVARD 3 FULLER PARK 3 NEW CITY 3 GRAND BOULEVARD 3 GRAND BOULEVARD 3 FULLER PARK 3 NEM SOUTH SIDE 3 GRAND BOULEVARD 3 FULLER PARK | Partially Verified - Unverified - Unverified - Unverified - Unverified - Partially Verified - Partially Verified - Partially Verified - Unverified - Partially Verified - | - - - - - |
| 20-9-201-060-0000 20-03-311-011-0000 20-03-311-010-0000 20-03-410-028-0000 20-04-443-034-0000 17-34-326-019-0000 20-09-200-021-0000 17-34-321-003-0000 20-09-200-021-0000 20-09-416-081-0000 20-09-416-081-0000 20-09-416-081-0000 20-09-318-021-0000 20-09-318-021-0000 20-09-219-001-0000 20-09-219-001-0000 20-09-218-027-0000 20-09-218-027-0000 20-09-218-0000 20-09-218-0000 20-09-218-0000 20-09-218-0000 20-09-218-0000 20-09-218-0000 20-09-218-00000 20-09-218-0000 20-09-218-0000 20-09-218-0000 20-09-218-0000 20-09-218-0000 20-09-218-0000 20-09-218-0000 20-09-218-0000 20-09-218-0000 20-09-218-027-0000 20-09-218-027-0000 20-09-218-027-0000 20-09-218-027-0000 20-09-218-027-0000 20-09-218-027-0000 20-09-218-027-0000 20-09-218-027-0000 20-09-218-027-0000 20-09-218-027-0000 20-09-218-028-0000 20-09-218-028-0000 20-09-218-048-0000 20-09-218-048-0000 20-09-218-048-0000 | 5309 S PRAIRIE AVE 4760 S PRINCETON AVE 4413 S CALUMET AVE 4413 S CALUMET AVE 4413 S CALUMET AVE 123 W 46TH PL 3841 S GILES AVE 5029 S CALUMET AVE 4728 S SHIELDS AVE 3807 S STATE ST 626 E 46TH ST 5444 S LA SALLE ST 5344 S S PRINCETON AVE 5408 S PRINCETON AVE 5408 S PRINCETON AVE 5408 S PRINCETON AVE 5409 S SHIELDS AVE 343 E GARFIELD BLVD 5001 S PRINCETON AVE 4741 S INDIANA AVE 4224 S WELLS ST 317 W 48TH PL 1718 S DEARBORN ST 442 E 43RD ST 5009 S SHIELDS AVE 5344 S WELLS ST 4433 S STEWART AVE 4624 S T LAWRENCE AVE 5414 S WELLS ST 4433 S STEWART AVE 4624 S ST LAWRENCE AVE 5411 S PRINCETON AVE 5526 S PERRY AVE 425 E 4STH PL 4951 S PRINCETON AVE 5526 S PERRY AVE 425 E 4STH PL 4951 S PRINCETON AVE 5526 S PERRY AVE 425 E 4STH PL 4951 S PRINCETON AVE 5602 S LA SALLE ST 309 W 53RD ST | Owned by City | RM-5 RS-3 RM-5 RM-5 RM-5 RM-5 RM-5 RM-5 RM-5 RM-5 | 3 WASHINGTON PARK 3 FULLER PARK 3 GRAND BOULEVARD 3 FULLER PARK 3 FULLER PARK 3 FULLER PARK 3 FULLER PARK 4 FULLER PARK 5 FULLER PARK 6 FULLER PARK 7 FULLER PARK 8 FULLER PARK 9 FULLER PARK 1 FULLER PARK 1 FULLER PARK 1 FULLER PARK 2 FULLER PARK 3 FULLER PARK 3 FULLER PARK 4 FULLER PARK 5 FULLER PARK 6 GRAND BOULEVARD 7 FULLER PARK 7 FULLER PARK 8 FULLER PARK 9 FULLER PARK | Partially Verified - Unverified - Partially Verified - Unverified - Unverified - Partially Verified - Unverified - Partially Verified - | - - - - - |
| 20-92-201-060-0000 20-03-311-0110-0000 20-03-311-0110-0000 20-04-443-034-0000 17-34-326-019-0000 20-09-200-021-0000 20-09-200-021-0000 20-09-418-047-0000 20-09-414-022-0000 20-09-416-061-0000 20-09-416-061-0000 20-09-416-061-0000 20-09-318-021-0000 20-09-318-021-0000 20-09-318-021-0000 20-09-318-021-0000 20-09-318-021-0000 20-09-219-001-0000 20-09-219-001-0000 20-09-218-00000 20-09-218-00000 20-09-218-00000 20-09-218-00000 20-09-218-00000 20-09-417-053-00000 20-09-417-053-00000 20-09-417-053-00000 20-09-417-053-00000 20-09-417-053-00000 20-09-417-053-00000 20-09-417-053-00000 20-09-417-053-00000 20-09-417-053-00000 20-09-417-053-00000 20-09-417-053-00000 20-09-417-053-00000 20-09-417-053-00000 20-09-417-053-00000 20-09-417-053-00000 20-09-417-053-00000 20-09-417-053-00000 20-09-417-053-00000 20-09-417-053-00000 20-09-212-035-00000 20-09-212-035-00000 | 5309 S PRAIRIE AVE 4760 S PRINCETON AVE 4413 S CALUMET AVE 4450 S CALUMET AVE 123 W 46TH PL 3841 S GIES AVE 5029 S CALUMET AVE 4728 S SHIELDS AVE 3807 S STATE ST 626 E 46TH ST 5644 S LA SALLE ST 5344 S SHIELDS AVE 5408 S PRINCETON AVE 5408 S PRINCETON AVE 5409 S SHIELDS AVE 343 E GARFIELD BLVD 5001 S PRINCETON AVE 5415 S PRINCETON AVE 5424 S WELLS ST 317 W 48TH PL 1718 S DEARBORN ST 442 E 43RD ST 5009 S SHIELDS AVE 5016 S PRINCETON AVE 5344 S WELLS ST 4438 S ST EVENET AVE 4624 S ST LAWRENCE AVE 5443 S ST EVENET AVE 4624 S ST LAWRENCE AVE 5411 S PRINCETON AVE 5526 S PERRY AVE 425 E 45TH PL 4951 S PRINCETON AVE 5526 S PERRY AVE 4626 S S A SALLE ST | Owned by City | RM-5 RS-3 RM-5 RM-5 RM-5 RM-5 RM-5 RM-5 RM-5 RS-3 RT-4 B3-1 RS-3 RS-3 RS-3 RS-3 RS-3 RS-3 RS-3 RS-3 | 3 WASHINGTON PARK 3 FULLER PARK 3 GRAND BOULEVARD 3 GRAND BOULEVARD 3 FOR BOULEVARD 3 FULLER PARK 3 DOUGLAS 3 GRAND BOULEVARD 3 FULLER PARK 3 DOUGLAS 3 GRAND BOULEVARD 3 FULLER PARK 3 NEW CITY 3 GRAND BOULEVARD 3 GRAND BOULEVARD 3 FULLER PARK 3 NEM SOUTH SIDE 3 GRAND BOULEVARD 3 FULLER PARK | Partially Verified - Unverified - Unverified - Unverified - Unverified - Partially Verified - Partially Verified - Partially Verified - Unverified - Partially Verified - | - - - - - |

| 20-03-122-035-0000 | | | | | | |
|--------------------------------------------------------------------------------------------------------------------------------------------------------------------------------------------------------------------------------------------------------------------------------------------------------------------------------------------------------------------------------------------------------------------------------------------------------------------------------------------------------------------------------------------------------------------------------------------------------------------------------------------------------------------------------------------------------------------------------------------------------------------------------------------------------------------------------------------------------------------------------------------------------------------------------------------------------------------------------------------------------------------------------------------------------------------------------------------------------------------------------------------------------------------------------------------------------------------------------------------------------------------------------------------------------------------------------------------------------------------------------------------------------------------------------------------------------------------------------------------------------------------------------------------------------------------------------------------------------------------------------------------------------------------------------------------------------------------------------------------------------------------------------------------------------------------------------------------------------------------------------------------------------------------------------------------------------------------------------------------------------------------------------------------------------------------------------------------------------------------------------|--------------------------------------------------------------------------------------------------------------------------------------------------------------------------------------------------------------------------------------------------------------------------------------------------------------------------------------------------------------------------------------------------------------------------------------------------------------------------------------------------------------------------------------------------------------------------------------------------------------------------------------------------------------------------------------------------------------------------------------------------------------------------------------------------------------------------------------------------------------------------------------------------------------------------------------------------------------------------------------------------------------------------------------------------------------------------------------------------------------------------------------------------------------------------------------------------------------------------------------------------------------------------------------------------------------------------------------------------------------------------------------------------------------------------------------------------------------------------------------------------------------------------------------------------------------------------------------------------------------------------------------------------------------------------------------------------------------------------------------------------------------------------------------------------------------------------------------------------------------------------------------------------------------------------------------------------------------------------------------------------------------------------------------------------------------------------------------------------------------------------------|-----------------------------------------------------------------------------------------------------------------------------------------------------------------------------------------------------------------------------------------------------------------------------------------------------------------------------------------------------------------------------------------------------------------------------------------------------------------------------------------------------------------------------------------------------------------------------------------------------------------------------------------------------------------------------------------------------------------------------------------------------------------------------------------------------------------------------------------------------------------------------------------------------------------------------------------------------------------------------------------------------------------------------------------------------------------------------------------------------------------------------------------------------------------------------------------------------------------------------------------------------------------------------------------------------------------------------------------------------------------------------------------------------------------------------------------------------------------------------------------------------------------------------------------------------------------------------------------------------------------------------------------------------------------------------------------------------------------------------------------------------------------------------------------------------------------------------------------------------------------|------------------------------------------------------------------------------------------------------------------------------------------------------|--------------------------------------------------------------------------------------------------------------------------------------------------------------------------------------------------------------------------------------------------------------------------------------------------------------------------------------------------------------------------------------------------------------------------------------------------------------------------------------------------------------------------------------------------------------------------------------------------------------------------------------------------------------------------------------------------------------------------------------------------------------------------------------------------------------------------------------------------------------------------------------------------------------------------------------------------------------------------------------------------------------------------------------------------------------------------------------------------------------------------------------------------------------------------------------------------------------------------------------------------------------------------------------------------------------------------------------------------------------------------------------------------------------------------------------------------------------------------------------------------------------------------------------------------------------------------------------------------------------------------------------------------------------------------------------------------------------------------------------------------------------------------------------------------------------------------------------------------------------------------------------------------------------------------------------------------------------------------------------------------------------------------------------------------------------------------------------------------------------------------------|--------------------------------------------------------------------------------------------------------------------------------------------------------------------------------------------------------------------------------------------------------------------------------------------------------------------------------------------------------------------------------------------------------------------------------------------------------------------------------------------------------------------------------------------------------------------------------------------------------------------------------------------------------------------------------------------------------------------------------------------------------------------------------------------------------------------------------------------------------------------------------------------------------------------------------------------------------------------------------------------------------------------------------------------------------------------------------------------------------------------------------------------------------------------------------------------------------------------------------------------------------------------------------------------------------------------------------------------------------------------------------------------------------------------------------------------------------------------------------------------------------------------------------------------------------------------------------------------------------------------------------------------------------------------------------------------------------------------------------------------------------------------------------------------------------------------------------------------------------------------------------------------------------------------------------------------------------------------------------------------------------------------------------------------------------------------------------------------------------------------------------|-----------------------|
| 20-03-122-033-0000 | 4226 S CALUMET AVE | Owned by City - | RM-5 | 3 GRAND BOULEVARD | Partially Verified - | - |
| 20-09-202-016-0000 | 4725 S PRINCETON AVE | Owned by City - | RS-3 | 3 FULLER PARK | Unverified - | - |
| 20-10-117-008-0000 | 4927 S CALUMET AVE | Owned by City - | RM-5 | 3 GRAND BOULEVARD | Partially Verified - | - |
| 20-16-207-026-0000 | 5619 S LAFAYETTE AVE | Owned by City - | RS-3 | 3 WASHINGTON PARK | Partially Verified - | - |
| 20-09-319-019-0000 | 5347 S LOWE AVE | Owned by City - | RS-3 | 3 NEW CITY | Unverified - | _ |
| 20-16-202-087-0000 | 5656 S WELLS ST | Owned by City - | RS-3 | 3 ENGLEWOOD | Unverified - | _ |
| 20-10-202-087-0000 | 49 E 47TH ST | | B3-2 | 3 GRAND BOULEVARD | Unverified - | - |
| | | Owned by City - | | | | - |
| 20-03-304-020-0000 | 4349 S PRAIRIE AVE | Owned by City - | RM-5 | 3 GRAND BOULEVARD | Partially Verified - | - |
| 20-03-303-026-0000 | 221 E 43RD ST | Owned by City - | B3-3 | 3 GRAND BOULEVARD | Partially Verified - | - |
| 20-03-418-018-0000 | 4521 S ST LAWRENCE AVE | Owned by City - | RT-4 | 3 GRAND BOULEVARD | Partially Verified - | - |
| 20-03-104-005-0000 | 301 E PERSHING RD | Owned by City - | B3-3 | 3 GRAND BOULEVARD | Unverified - | - |
| 20-16-204-043-0000 | 5550 S LA SALLE ST | Owned by City - | RS-3 | 3 ENGLEWOOD | Unverified - | - |
| 20-10-111-014-0000 | 4853 S CALUMET AVE | Owned by City - | RM-5 | 3 GRAND BOULEVARD | Partially Verified - | - |
| 20-10-116-015-0000 | 4955 S PRAIRIE AVE | Owned by City - | RM-5 | 3 GRAND BOULEVARD | Partially Verified - | _ |
| 20-09-202-032-0000 | 4765 S PRINCETON AVE | Owned by City - | RS-3 | 3 FULLER PARK | Unverified - | _ |
| 20-04-416-005-0000 | 4441 S PRINCETON AVE | | RS-3 | 3 FULLER PARK | Unverified - | |
| | | Owned by City - | | | | - |
| 17-34-301-017-0000 | 3500 S MICHIGAN AVE | Owned by City - | PD 627 | 3 DOUGLAS | Unverified - | - |
| 20-10-300-038-0000 | 5110 S WABASH AVE | Owned by City - | RT-4 | 3 WASHINGTON PARK | Partially Verified - | - |
| 20-09-416-024-0000 | 5407 S SHIELDS AVE | Owned by City - | RS-3 | 3 FULLER PARK | Unverified - | - |
| 20-09-218-017-0000 | 5039 S SHIELDS AVE | Owned by City - | RS-3 | 3 FULLER PARK | Unverified - | - |
| 20-03-400-064-0000 | 4334 S VINCENNES AVE | Owned by City - | RM-5 | 3 GRAND BOULEVARD | Partially Verified - | - |
| 20-03-105-003-0000 | 3911 S CALUMET AVE | Owned by City - | RM-5 | 3 GRAND BOULEVARD | Partially Verified - | - |
| 20-10-312-016-0000 | 5353 S PRAIRIE AVE | Owned by City - | RM-5 | 3 WASHINGTON PARK | Partially Verified - | _ |
| 20-09-212-061-0000 | 4861 S PRINCETON AVE | Owned by City - | RS-3 | 3 FULLER PARK | Unverified - | _ |
| | | | | | | |
| 20-16-204-022-0000 | 5633 S WENTWORTH AVE | Owned by City - | B3-1 | 3 ENGLEWOOD | Unverified - | - |
| 20-03-222-019-0000 | 443 E 42ND PL | Owned by City - | RM-5 | 3 GRAND BOULEVARD | Partially Verified - | - |
| 20-03-315-006-0000 | 215 E 45TH ST | Owned by City - | RM-5 | 3 GRAND BOULEVARD | Partially Verified - | - |
| 20-10-200-025-0000 | 4746 S VINCENNES AVE | Owned by City - | RM-5 | 3 GRAND BOULEVARD | Unverified - | - |
| 20-10-314-014-0000 | 5400 S PRAIRIE AVE | Owned by City - | RM-5 | 3 WASHINGTON PARK | Partially Verified - | - |
| 20-10-306-028-0000 | 5231 S CALUMET AVE | Owned by City - | RM-5 | 3 WASHINGTON PARK | Partially Verified - | - |
| 20-16-206-040-0000 | 5639 S PERRY AVE | Owned by City - | RS-3 | 3 WASHINGTON PARK | Partially Verified - | _ |
| 20-04-443-020-0000 | 127 W 46TH PL | Owned by City - | M1-2 | 3 FULLER PARK | Partially Verified - | |
| | | | | | | |
| 20-10-304-047-0000 | 5236 S PRAIRIE AVE | Owned by City - | RM-5 | 3 WASHINGTON PARK | Partially Verified - | - |
| 20-04-417-003-0000 | 4435 S WELLS ST | Owned by City - | RS-3 | 3 FULLER PARK | Unverified - | - |
| 20-09-401-007-0000 | 313 W 51ST PL | Owned by City - | RS-3 | 3 FULLER PARK | Unverified - | - |
| 20-04-426-005-0000 | 209 W 45TH ST | Owned by City - | B3-1 | 3 FULLER PARK | Unverified - | - |
| 20-04-402-003-0000 | 251 W 43RD ST | Owned by City - | B3-1 | 3 FULLER PARK | Unverified - | - |
| 20-09-400-005-0000 | 315 W 51ST ST | Owned by City - | RS-3 | 3 FULLER PARK | Unverified - | _ |
| 17-34-310-101-0000 | 3648 S GILES AVE | Owned by City - | RM-5 | 3 DOUGLAS | Partially Verified - | _ |
| | | | | | | |
| 20-16-204-054-0000 | 5630 S LA SALLE ST | Owned by City - | RS-3 | 3 ENGLEWOOD | Unverified - | - |
| 20-03-418-013-0000 | 633 E 45TH ST | Owned by City - | RT-4 | 3 GRAND BOULEVARD | Partially Verified - | - |
| 20-03-418-045-0000 | 622 E 46TH ST | Owned by City - | RT-4 | 3 GRAND BOULEVARD | Partially Verified - | - |
| 20-03-418-024-0000 | 4539 S ST LAWRENCE AVE | Owned by City - | RT-4 | 3 GRAND BOULEVARD | Partially Verified - | - |
| 20-10-301-002-0000 | 5111 S WABASH AVE | Owned by City - | RT-4 | 3 WASHINGTON PARK | Partially Verified - | - |
| 20-04-222-021-0000 | 4210 S PRINCETON AVE | Owned by City - | PD 54 | 3 FULLER PARK | Partially Verified - | _ |
| 20-09-218-021-0000 | 5002 S PRINCETON AVE | Owned by City - | RS-3 | 3 FULLER PARK | Unverified - | _ |
| 20-10-316-003-0000 | 5413 S CALUMET AVE | Owned by City - | RS-3 | 3 WASHINGTON PARK | Partially Verified - | _ |
| 20-09-400-023-0000 | 5120 S PRINCETON AVE | Owned by City - | RS-3 | 3 FULLER PARK | Unverified - | |
| 20-10-117-009-0000 | 4929 S CALUMET AVE | Owned by City - | RM-5 | 3 GRAND BOULEVARD | Partially Verified - | _ |
| | | | | | | |
| 20-03-400-070-0000 | 4352 S VINCENNES AVE | Owned by City - | RM-5 | 3 GRAND BOULEVARD | Partially Verified - | - |
| | 4043 S INDIANA AVE | Owned by City - | | | | |
| 20-03-109-017-0000 | | | RM-5 | 3 GRAND BOULEVARD | Partially Verified - | - |
| 20-03-200-007-0000 | 3923 S DR MARTIN LUTHER KING JR DR | Owned by City - | RM-5 | 3 GRAND BOULEVARD | Partially Verified - | - |
| | | | | | | - |
| 20-03-200-007-0000 | 3923 S DR MARTIN LUTHER KING JR DR | Owned by City - | RM-5 | 3 GRAND BOULEVARD | Partially Verified - | - - - |
| 20-03-200-007-0000 20-09-318-041-0000 | 3923 S DR MARTIN LUTHER KING JR DR 5340 S LOWE AVE | Owned by City - Owned by City - | RM-5 RS-3 | 3 GRAND BOULEVARD 3 NEW CITY | Partially Verified - Partially Verified - | - - - - |
| 20-03-200-007-0000 20-09-318-041-0000 20-10-207-022-0000 | 3923 S DR MARTIN LUTHER KING JR DR 5340 S LOWE AVE 430 E 48TH PL | Owned by City - Owned by City - Owned by City - Owned by City - | RM-5 RS-3 RM-5 | 3 GRAND BOULEVARD 3 NEW CITY 3 GRAND BOULEVARD | Partially Verified - Partially Verified - Partially Verified - | - - - - |
| 20-03-200-007-0000 20-09-318-041-0000 20-10-207-022-0000 20-04-443-025-0000 | 3923 S DR MARTIN LUTHER KING JR DR 5340 S LOWE AVE 430 E 48TH PL 148 W SWANN ST | Owned by City - | RM-5 RS-3 RM-5 RS-3 | 3 GRAND BOULEVARD 3 NEW CITY 3 GRAND BOULEVARD 3 FULLER PARK | Partially Verified - Partially Verified - Partially Verified - Partially Verified - Unverified - | - - - - |
| 20-03-200-007-0000 20-09-318-041-0000 20-10-207-022-0000 20-04-443-025-0000 17-34-313-008-0000 | 3923 S DR MARTIN LUTHER KING JR DR 5340 S LOWE AVE 430 E 48TH PL 148 W SWANN ST 3706 S WABASH AVE | Owned by City - | RM-5 RS-3 RM-5 RS-3 RM-5 | 3 GRAND BOULEVARD 3 NEW CITY 3 GRAND BOULEVARD 3 FULLER PARK 3 DOUGLAS | Partially Verified - Partially Verified - Partially Verified - Partially Verified - Unverified - Partially Verified - | - - - - - |
| 20-03-200-007-0000 20-09-318-041-0000 20-10-207-022-0000 20-04-443-025-0000 17-34-313-008-0000 20-10-311-011-0000 | 3923 S DR MARTIN LUTHER KING JR DR 5340 S LOWE AVE 430 E 48TH PL 148 W SWANN ST 3706 S WABASH AVE 5337 S INDIANA AVE | Owned by City - | RM-5 RS-3 RM-5 RS-3 RM-5 RM-5 | 3 GRAND BOULEVARD 3 NEW CITY 3 GRAND BOULEVARD 3 FULLER PARK 3 DOUGLAS 3 WASHINGTON PARK | Partially Verified - Partially Verified - Partially Verified - Partially Verified - Unverified - Partially Verified - Partially Verified - Partially Verified - | - |
| 20-03-200-007-0000 20-09-318-041-0000 20-10-207-022-0000 20-04-443-025-0000 17-34-313-008-0000 20-10-311-011-0000 20-10-202-019-0000 20-03-409-007-0000 | 3923 S DR MARTIN LUTHER KING JR DR 5340 S LOWE AVE 430 E 48TH PL 148 W SWANN ST 3706 S WABASH AVE 5337 S INDIANA AVE 4738 S ST LAWRENCE AVE 4451 S VINCENNES AVE | Owned by City - | RM-5 RS-3 RM-5 RS-3 RM-5 RM-5 RM-5 | 3 GRAND BOULEVARD 3 NEW CITY 3 GRAND BOULEVARD 3 FULLER PARK 3 DOUGLAS 3 WASHINGTON PARK 3 GRAND BOULEVARD 3 GRAND BOULEVARD | Partially Verified - Partially Verified - Partially Verified - Partially Verified - Unverified - Partially Verified - Partially Verified - Partially Verified - Partially Verified - | - |
| 20-03-200-007-0000 20-09-318-041-0000 20-10-207-022-0000 20-04-443-025-0000 17-34-313-008-0000 20-10-311-011-0000 20-10-202-019-0000 20-03-409-007-0000 20-16-204-028-0000 | 3923 S DR MARTIN LUTHER KING JR DR 5340 S LOWE AVE 430 E 48TH PL 148 W SWANN ST 3706 S WABASH AVE 5337 S INDIANA AVE 4738 S ST LAWRENCE AVE 4451 S VINCENNES AVE 5645 S WENTWORTH AVE | Owned by City | RM-5 RS-3 RM-5 RS-3 RM-5 RM-5 RM-5 RM-5 RM-5 | 3 GRAND BOULEVARD 3 NEW CITY 3 GRAND BOULEVARD 3 FULLER PARK 3 DOUGLAS 3 WASHINGTON PARK 3 GRAND BOULEVARD 3 GRAND BOULEVARD 3 ENGLEWOOD | Partially Verified - Partially Verified - Partially Verified - Partially Verified - Unverified - Partially Verified - | - |
| 20-03-200-007-0000 20-09-318-041-0000 20-10-207-022-0000 20-04-443-025-0000 17-34-313-008-0000 20-10-311-011-0000 20-10-202-019-0000 20-03-409-007-0000 20-16-204-028-0000 20-10-305-047-0000 | 3923 S DR MARTIN LUTHER KING JR DR 5340 S LOWE AVE 430 E 48TH PL 148 W SWANN ST 3706 S WABASH AVE 5337 S INDIANA AVE 4738 S ST LAWRENCE AVE 4451 S VINCENNES AVE 5645 S WENTWORTH AVE 5246 S CALUMET AVE | Owned by City - | RM-5 RS-3 RM-5 RS-3 RM-5 RM-5 RM-5 RM-5 RM-5 B3-1 RM-5 | 3 GRAND BOULEVARD 3 NEW CITY 3 GRAND BOULEVARD 3 FULLER PARK 3 DOUGLAS 3 WASHINGTON PARK 3 GRAND BOULEVARD 3 GRAND BOULEVARD 3 ENGLEWOOD 3 WASHINGTON PARK | Partially Verified - | - |
| 20-03-200-007-0000 20-09-318-041-0000 20-10-207-022-0000 20-04-443-025-0000 17-34-313-008-0000 20-10-311-011-0000 20-10-202-019-0000 20-03-409-007-0000 20-16-204-028-0000 20-10-305-047-0000 17-33-415-008-0000 | 3923 S DR MARTIN LUTHER KING JR DR 5340 S LOWE AVE 430 E 48TH PL 148 W SWANN ST 3706 S WABASH AVE 5337 S INDIANA AVE 4738 S ST LAWRENCE AVE 4451 S VINCENNES AVE 5645 S WENTWORTH AVE 5246 S CALUMET AVE 3723 S LA SALLE ST | Owned by City - | RM-5 RS-3 RM-5 RS-3 RM-5 RM-5 RM-5 RM-5 RM-5 B3-1 RM-5 RT-4 | 3 GRAND BOULEVARD 3 NEW CITY 3 GRAND BOULEVARD 3 FULLER PARK 3 DOUGLAS 3 WASHINGTON PARK 3 GRAND BOULEVARD 3 GRAND BOULEVARD 3 ENGLEWOOD 3 WASHINGTON PARK 3 ARMOUR SQUARE | Partially Verified - Partially Verified - Partially Verified - Partially Verified - Unverified - Partially Verified - Unverified - Unverified - | - |
| 20-03-200-007-0000 20-09-318-041-0000 20-10-207-022-0000 20-04-443-025-0000 17-34-313-008-0000 20-10-311-011-0000 20-10-202-019-0000 20-03-409-007-0000 20-10-305-047-0000 20-10-305-047-0000 17-33-415-008-0000 20-09-414-032-0000 | 3923 S DR MARTIN LUTHER KING JR DR 5340 S LOWE AVE 430 E 48TH PL 148 W SWANN ST 3706 S WABASH AVE 5337 S INDIANA AVE 4738 S ST LAWEENCE AVE 4451 S VINCENNES AVE 5645 S WENTWORTH AVE 5246 S CALUMET AVE 3723 S LA SALLE ST 5404 S SHIELDS AVE | Owned by City | RM-5 RS-3 RM-5 RS-3 RM-5 RM-5 RM-5 RM-5 RM-5 RM-5 RM-5 RM-5 | 3 GRAND BOULEVARD 3 NEW CITY 3 GRAND BOULEVARD 3 FULLER PARK 3 DOUGLAS 3 WASHINGTON PARK 3 GRAND BOULEVARD 3 GRAND BOULEVARD 3 ENGLEWOOD 3 WASHINGTON PARK 3 ARMOUR SQUARE 3 FULLER PARK | Partially Verified - Partially Verified - Partially Verified - Partially Verified - Unverified - Partially Verified - Unverified - Partially Verified - Partially Verified - | - |
| 20-03-200-007-0000 20-09-318-041-0000 20-10-207-022-0000 20-04-443-025-0000 17-34-313-008-0000 20-10-311-011-0000 20-10-202-019-0000 20-03-409-007-0000 20-10-305-047-0000 17-33-415-008-0000 17-33-415-008-0000 20-09-414-032-0000 20-03-414-030-0000 | 3923 S DR MARTIN LUTHER KING JR DR 5340 S LOWE AVE 430 E 48TH PL 148 W SWANN ST 3706 S WABASH AVE 5337 S INDIANA AVE 4738 S ST LAWRENCE AVE 4451 S VINCENNES AVE 5645 S WENTWORTH AVE 5246 S CALUMET AVE 3723 S LA SALLE ST 5404 S SHIELDS AVE | Owned by City | RM-5 RS-3 RM-5 RS-3 RM-5 RM-5 RM-5 RM-5 B3-1 RM-5 RT-4 RS-3 RM-5 | 3 GRAND BOULEVARD 3 NEW CITY 3 GRAND BOULEVARD 3 FULLER PARK 3 DOUGLAS 3 WASHINGTON PARK 3 GRAND BOULEVARD 3 GRAND BOULEVARD 3 ENGLEWOOD 3 WASHINGTON PARK 3 ARMOUR SQUARE 3 FULLER PARK 3 GRAND BOULEVARD | Partially Verified - Partially Verified - Partially Verified - Partially Verified - Unverified - Partially Verified - | - |
| 20-03-200-007-0000 20-09-318-041-0000 20-10-207-022-0000 20-04-443-025-0000 17-34-313-008-0000 20-10-311-011-0000 20-10-202-019-0000 20-03-409-007-0000 20-10-305-047-0000 20-10-305-047-0000 17-33-415-008-0000 20-09-414-032-0000 | 3923 S DR MARTIN LUTHER KING JR DR 5340 S LOWE AVE 430 E 48TH PL 148 W SWANN ST 3706 S WABASH AVE 5337 S INDIANA AVE 4738 S ST LAWEENCE AVE 4451 S VINCENNES AVE 5645 S WENTWORTH AVE 5246 S CALUMET AVE 3723 S LA SALLE ST 5404 S SHIELDS AVE | Owned by City | RM-5 RS-3 RM-5 RS-3 RM-5 RM-5 RM-5 RM-5 RM-5 RM-5 RM-5 RM-5 | 3 GRAND BOULEVARD 3 NEW CITY 3 GRAND BOULEVARD 3 FULLER PARK 3 DOUGLAS 3 WASHINGTON PARK 3 GRAND BOULEVARD 3 GRAND BOULEVARD 3 ENGLEWOOD 3 WASHINGTON PARK 3 ARMOUR SQUARE 3 FULLER PARK | Partially Verified - Partially Verified - Partially Verified - Partially Verified - Unverified - Partially Verified - Unverified - Partially Verified - Partially Verified - | |
| 20-03-200-007-0000 20-09-318-041-0000 20-10-207-022-0000 20-04-443-025-0000 17-34-313-008-0000 20-10-311-011-0000 20-10-202-019-0000 20-03-409-007-0000 20-10-305-047-0000 17-33-415-008-0000 17-33-415-008-0000 20-09-414-032-0000 20-03-414-030-0000 | 3923 S DR MARTIN LUTHER KING JR DR 5340 S LOWE AVE 430 E 48TH PL 148 W SWANN ST 3706 S WABASH AVE 5337 S INDIANA AVE 4738 S ST LAWRENCE AVE 4451 S VINCENNES AVE 5645 S WENTWORTH AVE 5246 S CALUMET AVE 3723 S LA SALLE ST 5404 S SHIELDS AVE | Owned by City | RM-5 RS-3 RM-5 RS-3 RM-5 RM-5 RM-5 RM-5 B3-1 RM-5 RT-4 RS-3 RM-5 | 3 GRAND BOULEVARD 3 NEW CITY 3 GRAND BOULEVARD 3 FULLER PARK 3 DOUGLAS 3 WASHINGTON PARK 3 GRAND BOULEVARD 3 GRAND BOULEVARD 3 ENGLEWOOD 3 WASHINGTON PARK 3 ARMOUR SQUARE 3 FULLER PARK 3 GRAND BOULEVARD | Partially Verified - Partially Verified - Partially Verified - Partially Verified - Unverified - Partially Verified - | |
| 20-03-200-007-0000 20-09-318-041-0000 20-10-207-022-0000 20-04-443-025-0000 17-34-313-008-0000 20-10-311-011-0000 20-10-202-019-0000 20-10-305-047-0000 20-10-305-047-0000 17-33-415-008-0000 20-03-414-032-0000 20-03-414-032-0000 20-03-414-030-0000 20-10-108-014-00000 20-03-203-027-0000 | 3923 S DR MARTIN LUTHER KING JR DR 5340 S LOWE AVE 430 E 48TH PL 148 W SWANN ST 3706 S WABASH AVE 5337 S INDIANA AVE 4738 S ST LAWEENCE AVE 4451 S VINCENNES AVE 5645 S WENTWORTH AVE 5246 S CALUMET AVE 3723 S LA SALLE ST 5404 S SHIELDS AVE 4510 S VINCENNES AVE 4510 S VINCENNES AVE 4510 S VINCENNES AVE 4510 S VINCENNES AVE 4511 S LA SALLE ST 5404 S SHIELDS AVE 4516 S INDIANA AVE 521 E OAKWOOD BLVD | Owned by City | RM-5 RS-3 RM-5 RS-3 RM-5 RM-5 RM-5 RM-5 RM-5 RM-5 RT-4 RS-3 RM-5 RM-5 RM-5 | 3 GRAND BOULEVARD 3 NEW CITY 3 FULLER PARK 3 DOUGLAS 3 WASHINGTON PARK 3 GRAND BOULEVARD 3 GRAND BOULEVARD 3 GRAND BOULEVARD 3 WASHINGTON PARK 4 ARMOUR SQUARE 5 FULLER PARK 5 GRAND BOULEVARD 6 GRAND BOULEVARD 7 GRAND BOULEVARD | Partially Verified - | |
| 20-03-200-007-0000 20-09-318-041-0000 20-10-207-022-0000 20-04-443-025-0000 17-34-313-008-0000 20-10-311-011-0000 20-10-202-019-0000 20-03-409-007-0000 20-10-305-047-0000 17-33-415-008-0000 20-09-414-032-0000 20-10-108-014-0000 20-10-108-014-0000 20-10-108-014-0000 20-10-305-027-0000 | 3923 S DR MARTIN LUTHER KING JR DR 5340 S LOWE AVE 430 E 48TH PL 148 W SWANN ST 3706 S WABASH AVE 5337 S INDIANA AVE 4738 S ST LAWRENCE AVE 4451 S VINCENNES AVE 5645 S WENTWORTH AVE 5246 S CALUMET AVE 3723 S LA SALLE ST 5404 S SHELDS AVE 4510 S VINCENNES AVE 4816 S INDIANA AVE 521 E OAKWOOD BLVD 3638 S WABASH AVE | Owned by City | RM-5 RS-3 RM-5 RS-3 RM-5 RM-5 RM-5 RM-5 RM-5 RM-5 RT-4 RS-3 RM-5 RM-5 RM-5 | 3 GRAND BOULEVARD 3 NEW CITY 3 GRAND BOULEVARD 3 FULLER PARK 3 DOUGLAS 3 WASHINGTON PARK 3 GRAND BOULEVARD 3 GRAND BOULEVARD 3 GRAND BOULEVARD 3 WASHINGTON PARK 3 ARMOUR SQUARE 3 FULLER PARK 3 GRAND BOULEVARD 3 GRAND BOULEVARD 3 GRAND BOULEVARD 3 GRAND BOULEVARD 3 DOUGLAS | Partially Verified - Unverified - Unverified - | |
| 20-03-200-007-0000 20-09-318-041-0000 20-10-207-022-0000 17-34-313-008-0000 20-10-311-011-0000 20-10-202-019-0000 20-03-409-007-0000 20-13-34-115-008-0000 20-10-305-047-0000 17-33-415-008-0000 20-03-414-032-0000 20-03-203-027-0000 21-33-203-027-0000 21-33-203-027-0000 21-33-203-027-0000 20-03-122-038-0000 | 3923 S DR MARTIN LUTHER KING JR DR 5340 S LOWE AVE 430 E 48TH PL 148 W SWANN ST 3706 S WABASH AVE 5337 S INDIANA AVE 4738 S ST LAWRENCE AVE 4451 S VINCENNES AVE 5645 S WENTWORTH AVE 5246 S CALUMET AVE 3723 S LA SALLE ST 5404 S SHIELDS AVE 4510 S VINCENNES AVE 4816 S INDIANA AVE 521 E OAKWOOD BLVD 3638 S WABASH AVE 4232 S CALUMET AVE | Owned by City | RM-5 RS-3 RM-5 RS-3 RM-5 RM-5 RM-5 B3-1 RM-5 RT-4 RS-3 RM-5 RM-5 RM-5 | 3 GRAND BOULEVARD 3 NEW CITY 3 GRAND BOULEVARD 3 FULLER PARK 3 DOUGLAS 3 WASHINGTON PARK 3 GRAND BOULEVARD 3 GRAND BOULEVARD 3 ENGLEWOOD 3 WASHINGTON PARK 3 ARMOUR SQUARE 3 FULLER PARK 3 GRAND BOULEVARD 3 DOUGLAS 3 OGRAND BOULEVARD | Partially Verified - | |
| 20-03-200-007-0000 20-09-318-041-0000 20-10-207-022-0000 20-04-443-025-0000 17-34-313-008-0000 20-10-311-011-0000 20-10-202-019-0000 20-03-409-007-0000 20-10-305-047-0000 17-33-415-008-0000 20-03-414-032-0000 20-03-414-032-0000 20-03-414-030-0000 20-03-414-030-0000 20-03-203-027-0000 17-34-306-026-0000 20-03-218-016-0000 20-03-218-016-0000 20-03-418-016-0000 | 3923 S DR MARTIN LUTHER KING JR DR 5340 S LOWE AVE 430 E 48TH PL 148 W SWANN ST 3706 S WABASH AVE 5337 S INDIANA AVE 4738 S ST LAWRENCE AVE 4451 S VINCENNES AVE 5645 S WENTWORTH AVE 5246 S CALLIMET AVE 3723 S LA SALLE ST 5404 S SHIELDS AVE 4510 S VINCENNES AVE 4510 S VINCENNES AVE 4510 S VINCENNES AVE 4510 S VINCENNES AVE 4510 S WINCENNES AVE 4525 S WABASH AVE 4222 S CALLIMET AVE 635 E 45TH ST | Owned by City | RM-5 RS-3 RM-5 RS-3 RM-5 RM-5 RM-5 RM-5 RM-5 RM-5 RM-5 RM-5 | 3 GRAND BOULEVARD 3 NEW CITY 3 GRAND BOULEVARD 3 FULLER PARK 3 DOUGLAS 3 WASHINGTON PARK 3 GRAND BOULEVARD 3 GRAND BOULEVARD 3 ENGLEWOOD 3 WASHINGTON PARK 4 ARMOUR SQUARE 5 FULLER PARK 5 GRAND BOULEVARD 6 GRAND BOULEVARD 7 GRAND BOULEVARD | Partially Verified - | |
| 20-03-200-007-0000 20-09-318-041-0000 20-10-207-022-0000 20-04-443-025-0000 17-34-313-008-0000 20-10-311-011-0000 20-10-202-019-0000 20-03-409-007-0000 20-13-34-15-008-0000 20-10-305-047-0000 17-33-415-008-0000 20-03-414-030-0000 20-10-108-014-0000 20-10-305-047-0000 17-34-306-026-0000 20-03-122-038-0000 20-03-122-038-0000 20-03-122-038-0000 20-03-122-038-0000 20-03-302-040-0000 | 3923 S DR MARTIN LUTHER KING JR DR 5340 S LOWE AVE 430 E 48TH PL 148 W SWANN ST 3706 S WABASH AVE 5337 S INDIANA AVE 4738 S ST LAWRENCE AVE 4451 S VINCENNES AVE 5645 S WENTWORTH AVE 5246 S CALUMET AVE 3723 S LA SALLE ST 5404 S SHELDS AVE 4510 S VINCENNES AVE 4816 S INDIANA AVE 521 E OAKWOOD BLVD 3638 S WABASH AVE 4232 S CALUMET AVE 635 E 45TH ST 5134 S LOWE AVE | Owned by City | RM-5 RS-3 RM-5 RS-3 RM-5 RM-5 RM-5 RM-5 RM-5 RT-4 RS-3 RM-5 RM-5 RM-5 RM-5 RM-5 | 3 GRAND BOULEVARD 3 NEW CITY 3 GRAND BOULEVARD 3 FULLER PARK 3 DOUGLAS 3 WASHINGTON PARK 3 GRAND BOULEVARD 3 GRAND BOULEVARD 3 GRAND BOULEVARD 3 WASHINGTON PARK 3 ARMOUR SQUARE 3 FULLER PARK 3 GRAND BOULEVARD 3 GRAND BOULEVARD 3 GRAND BOULEVARD 3 GRAND BOULEVARD 3 DOUGLAS 3 GRAND BOULEVARD 3 ROWNERS AND BOULEVARD 3 GRAND BOULEVARD 3 ROWNERS AND BOULEVARD | Partially Verified - Unverified - Unverified - | |
| 20-03-200-007-0000 20-09-318-041-0000 20-10-207-022-0000 17-34-313-008-0000 20-10-311-011-0000 20-10-202-019-0000 20-03-409-007-0000 20-13-3415-008-0000 20-13-3415-008-0000 20-13-3415-008-0000 20-03-414-032-0000 20-03-414-030-0000 20-03-203-027-0000 17-33-203-027-0000 20-03-418-010-0000 20-03-418-010-0000 20-03-418-010-0000 20-03-418-010-0000 20-03-418-010-0000 20-03-418-010-0000 20-03-418-010-0000 20-03-418-010-0000 20-03-00000 20-03-000000000000000 | 3923 S DR MARTIN LUTHER KING JR DR 5340 S LOWE AVE 430 E 48TH PL 148 W SWANN ST 3706 S WABASH AVE 5337 S INDIANA AVE 4738 S ST LAWRENCE AVE 4451 S VINCENNES AVE 5645 S WENTWORTH AVE 5246 S CALUMET AVE 3723 S LA SALLE ST 5404 S SHIELDS AVE 4510 S VINCENNES AVE 4816 S INDIANA AVE 521 E OAKWOOD BLVD 3638 S WABASH AVE 4232 S CALUMET AVE 4323 S CALUMET AVE 534 S CALUMET AVE 535 S SALLE ST 5404 S STILLE ST 5404 S STILLE ST 5404 S STILLE SALLE ST 5404 S STILLE SALLE ST 5404 S STILLE SALLE ST 5310 S SALLE ST 5310 | Owned by City | RM-5 RS-3 RM-5 RS-3 RM-5 RM-5 RM-5 RM-5 RT-4 RS-3 RM-5 RM-5 RM-5 RM-5 RM-5 RM-5 | 3 GRAND BOULEVARD 3 NEW CITY 3 GRAND BOULEVARD 3 FULLER PARK 3 DOUGLAS 3 WASHINGTON PARK 3 GRAND BOULEVARD 3 GRAND BOULEVARD 3 ENGLEWOOD 3 WASHINGTON PARK 3 ARMOUR SQUARE 3 FULLER PARK 4 GRAND BOULEVARD 3 GRAND BOULEVARD 4 GRAND BOULEVARD 5 GRAND BOULEVARD 5 GRAND BOULEVARD 6 GRAND BOULEVARD 7 GRAND BOULEVARD | Partially Verified - Partially Verified - Partially Verified - Partially Verified - Unverified - Partially Verified - Unverified - Partially Verified - Partially Verified - Partially Verified - Partially Verified - Unverified - Unverified - Unverified - Unverified - Unverified - | |
| 20-03-200-007-0000 20-09-318-041-0000 20-10-207-022-0000 20-04-443-025-0000 17-34-313-008-0000 20-10-311-011-0000 20-10-202-019-0000 20-10-305-047-0000 20-10-305-047-0000 17-33-415-008-0000 20-03-414-032-0000 20-03-414-032-0000 20-03-218-014-0000 20-03-218-014-0000 20-03-218-014-0000 20-03-218-014-0000 20-03-218-014-0000 20-03-218-014-0000 20-03-218-014-0000 20-03-218-014-0000 20-03-218-014-0000 20-03-218-014-0000 20-03-028-0000 20-10-117-003-0000 | 3923 S DR MARTIN LUTHER KING JR DR 5340 S LOWE AVE 430 E 48TH PL 148 W SWANN ST 3706 S WABASH AVE 5337 S INDIANA AVE 4738 S ST LAWRENCE AVE 4451 S VINCENNES AVE 5645 S WENTWORTH AVE 5246 S CALUMET AVE 3723 S LA SALLE ST 5404 S SHIELDS AVE 4510 S VINCENNES AVE 4816 S INDIANA AVE 521 E OAKWOOD BLVD 3638 S WABASH AVE 4232 S CALUMET AVE 635 E 45TH ST 5134 S LOWE AVE 5542 S SHIELDS AVE | Owned by City | RM-5 RS-3 RM-5 RS-3 RM-5 RM-5 RM-5 B3-1 RM-5 RT-4 RS-3 RM-5 RM-5 RM-5 RM-5 RM-5 | 3 GRAND BOULEVARD 3 NEW CITY 3 GRAND BOULEVARD 3 FULLER PARK 3 DOUGLAS 3 WASHINGTON PARK 3 GRAND BOULEVARD 3 GRAND BOULEVARD 3 GRAND BOULEVARD 3 ENGLEWOOD 3 WASHINGTON PARK 4 ARMOUR SQUARE 5 FULLER PARK 5 GRAND BOULEVARD 6 GRAND BOULEVARD 7 GRAND BOULEVARD | Partially Verified - Unverified - Partially Verified - Unverified - Unverified - Unverified - Unverified - Unverified - Partially Verified - Partially Verified - Unverified - Partially Verified - | |
| 20-03-200-007-0000 20-09-318-041-0000 20-10-207-022-0000 20-04-443-025-0000 17-34-313-008-0000 20-10-311-011-0000 20-10-202-019-0000 20-13-349-007-0000 20-13-3415-008-0000 20-10-305-047-0000 17-33-415-008-0000 20-03-414-030-0000 20-10-108-014-0000 20-10-312-038-0000 20-03-122-038-0000 20-03-122-038-0000 20-03-122-038-0000 20-03-121-038-0000 20-10-108-01-0000 20-10-108-01-0000 20-108-01-0000 20-108-01-0000 20-108-01-0000 20-108-01-0000 20-108-01-0000 | 3923 S DR MARTIN LUTHER KING JR DR 5340 S LOWE AVE 430 E 48TH PL 148 W SWANN ST 3706 S WABASH AVE 5337 S INDIANA AVE 4738 S ST LAWRENCE AVE 4451 S VINCENNES AVE 5645 S WENTWORTH AVE 5246 S CALUMET AVE 3723 S LA SALLE ST 5404 S SHELDS AVE 4510 S VINCENNES AVE 4816 S INDIANA AVE 521 E OAKWOOD BLVD 3638 S WABASH AVE 4232 S CALUMET AVE 5542 S SHIELDS AVE 4510 S CALUMET AVE 5542 S SHIELDS AVE 4907 S CALUMET AVE 4409 S CALUMET AVE | Owned by City | RM-5 RS-3 RM-5 RS-3 RM-5 RM-5 RM-5 RM-5 RM-5 RM-5 RM-5 RM-5 | 3 GRAND BOULEVARD 3 NEW CITY 3 FULLER PARK 3 DOUGLAS 3 WASHINGTON PARK 3 GRAND BOULEVARD 3 GRAND BOULEVARD 3 GRAND BOULEVARD 3 GRAND BOULEVARD 3 WASHINGTON PARK 3 ARMOUR SQUARE 4 FULLER PARK 3 GRAND BOULEVARD 3 REW CITY 3 ENGLEWOOD 3 GRAND BOULEVARD | Partially Verified - Unverified - Unverified - Unverified - Unverified - Partially Verified - | |
| 20-03-200-007-0000 20-09-318-041-0000 20-10-207-022-0000 20-04-443-025-0000 17-34-313-008-0000 20-10-311-011-0000 20-10-202-019-0000 20-10-305-047-0000 20-10-305-047-0000 17-33-415-008-0000 20-03-414-032-0000 20-03-414-032-0000 20-03-218-014-0000 20-03-218-014-0000 20-03-218-014-0000 20-03-218-014-0000 20-03-218-014-0000 20-03-218-014-0000 20-03-218-014-0000 20-03-218-014-0000 20-03-218-014-0000 20-03-218-014-0000 20-03-028-0000 20-10-117-003-0000 | 3923 S DR MARTIN LUTHER KING JR DR 5340 S LOWE AVE 430 E 48TH PL 148 W SWANN ST 3706 S WABASH AVE 5337 S INDIANA AVE 4738 S ST LAWRENCE AVE 4451 S VINCENNES AVE 5645 S WENTWORTH AVE 5246 S CALUMET AVE 3723 S LA SALLE ST 5404 S SHIELDS AVE 4510 S VINCENNES AVE 4816 S INDIANA AVE 521 E OAKWOOD BLVD 3638 S WABASH AVE 4232 S CALUMET AVE 635 E 45TH ST 5134 S LOWE AVE 5542 S SHIELDS AVE | Owned by City | RM-5 RS-3 RM-5 RS-3 RM-5 RM-5 RM-5 B3-1 RM-5 RT-4 RS-3 RM-5 RM-5 RM-5 RM-5 RM-5 | 3 GRAND BOULEVARD 3 NEW CITY 3 GRAND BOULEVARD 3 FULLER PARK 3 DOUGLAS 3 WASHINGTON PARK 3 GRAND BOULEVARD 3 GRAND BOULEVARD 3 GRAND BOULEVARD 3 ENGLEWOOD 3 WASHINGTON PARK 4 ARMOUR SQUARE 5 FULLER PARK 5 GRAND BOULEVARD 6 GRAND BOULEVARD 7 GRAND BOULEVARD | Partially Verified - Unverified - Partially Verified - Unverified - Unverified - Unverified - Unverified - Unverified - Partially Verified - Partially Verified - Unverified - Partially Verified - | |
| 20-03-200-007-0000 20-09-318-041-0000 20-10-207-022-0000 20-04-443-025-0000 17-34-313-008-0000 20-10-311-011-0000 20-10-202-019-0000 20-13-349-007-0000 20-13-3415-008-0000 20-10-305-047-0000 17-33-415-008-0000 20-03-414-030-0000 20-10-108-014-0000 20-10-312-038-0000 20-03-122-038-0000 20-03-122-038-0000 20-03-122-038-0000 20-03-121-038-0000 20-10-108-010-0000 20-10-108-010-0000 20-10-108-010-0000 20-10-108-010-0000 20-10-108-010-0000 | 3923 S DR MARTIN LUTHER KING JR DR 5340 S LOWE AVE 430 E 48TH PL 148 W SWANN ST 3706 S WABASH AVE 5337 S INDIANA AVE 4738 S ST LAWRENCE AVE 4451 S VINCENNES AVE 5645 S WENTWORTH AVE 5246 S CALUMET AVE 3723 S LA SALLE ST 5404 S SHELDS AVE 4510 S VINCENNES AVE 4816 S INDIANA AVE 521 E OAKWOOD BLVD 3638 S WABASH AVE 4232 S CALUMET AVE 5542 S SHIELDS AVE 4510 S CALUMET AVE 5542 S SHIELDS AVE 4907 S CALUMET AVE 4409 S CALUMET AVE | Owned by City | RM-5 RS-3 RM-5 RS-3 RM-5 RM-5 RM-5 RM-5 RM-5 RM-5 RM-5 RM-5 | 3 GRAND BOULEVARD 3 NEW CITY 3 FULLER PARK 3 DOUGLAS 3 WASHINGTON PARK 3 GRAND BOULEVARD 3 GRAND BOULEVARD 3 GRAND BOULEVARD 3 GRAND BOULEVARD 3 WASHINGTON PARK 3 ARMOUR SQUARE 4 FULLER PARK 3 GRAND BOULEVARD 3 REW CITY 3 ENGLEWOOD 3 GRAND BOULEVARD | Partially Verified - Unverified - Unverified - Unverified - Unverified - Partially Verified - | |
| 20-03-200-007-0000 20-09-318-041-0000 20-10-207-022-0000 20-04-443-025-0000 17-34-313-008-0000 20-10-311-011-0000 20-10-202-019-0000 20-10-305-047-0000 20-10-305-047-0000 20-10-305-047-0000 20-03-414-032-0000 20-03-414-032-0000 20-03-414-030-0000 20-03-418-014-0000 20-03-203-027-0000 17-34-306-026-0000 20-03-11-005-0000 20-03-311-005-0000 20-03-311-005-0000 20-03-311-005-0000 20-03-311-005-0000 20-03-311-005-0000 | 3923 S DR MARTIN LUTHER KING JR DR 5340 S LOWE AVE 430 E 48TH PL 148 W SWANN ST 3706 S WABASH AVE 5337 S INDIANA AVE 4738 S ST LAWRENCE AVE 4451 S VINCENNES AVE 5645 S WENTWORTH AVE 5246 S CALUMET AVE 3723 S LA SALE ST 5404 S SHIELDS AVE 4510 S VINCENNES AVE 4510 S WINCENNES AVE 4510 S VINCENNES AVE 4510 S VINCENNES AVE 4515 S LOWE AVE 521 E OAKWOOD BLVD 3638 S WABASH AVE 4232 S CALUMET AVE 435 E 45TH ST 5134 S LOWE AVE 5542 S SHIELDS AVE 4907 S CALUMET AVE 4409 S CALUMET AVE 4505 S CALUMET AVE 4505 S CALUMET AVE 4505 S CALUMET AVE | Owned by City | RM-5 RS-3 RM-5 RS-3 RM-5 RM-5 RM-5 B3-1 RM-5 RT-4 RS-3 RM-5 RM-5 RM-5 RM-5 RM-5 RM-5 RM-5 RM-5 | 3 GRAND BOULEVARD 3 NEW CITY 3 GRAND BOULEVARD 3 FULLER PARK 3 DOUGLAS 3 WASHINGTON PARK 3 GRAND BOULEVARD 3 GRAND BOULEVARD 3 ENGLEWOOD 3 WASHINGTON PARK 3 GRAND BOULEVARD 3 FULLER PARK 3 GRAND BOULEVARD 3 FANGLEWOOD 3 GRAND BOULEVARD 3 GRAND BOULEVARD 3 FANGLEWOOD | Partially Verified - | |
| 20-03-200-007-0000 20-09-318-041-0000 20-10-207-022-0000 20-04-443-025-0000 17-34-313-008-0000 20-10-202-019-0000 20-03-409-007-0000 20-10-305-047-0000 17-33-415-008-0000 20-10-305-047-0000 17-33-415-008-0000 20-03-414-032-0000 20-10-108-014-0000 20-10-305-047-0000 17-34-306-026-0000 20-10-305-047-0000 17-34-306-026-0000 20-03-212-038-0000 20-03-213-038-0000 20-03-213-038-0000 20-03-213-038-0000 20-03-311-005-0000 20-03-311-005-0000 20-03-311-005-0000 20-03-311-005-0000 20-03-311-005-0000 20-03-311-005-0000 20-03-311-005-0000 20-03-311-005-0000 20-03-11-005-0000 20-03-11-005-0000 20-03-11-005-0000 20-03-11-005-0000 20-03-11-005-0000 20-03-11-005-0000 | 3923 S DR MARTIN LUTHER KING JR DR 5340 S LOWE AVE 430 E 48TH PL 148 W SWANN ST 3706 S WABASH AVE 5337 S INDIANA AVE 4738 S ST LAWRENCE AVE 4451 S VINCENNES AVE 5645 S WENTWORTH AVE 5246 S CALUMET AVE 3723 S LA SALLE ST 5404 S SHIELDS AVE 4510 S VINCENNES AVE 4510 S VINCENNES AVE 4816 S INDIANA AVE 521 E OAKWOOD BLVD 3638 S WABASH AVE 4232 S CALUMET AVE 5542 S SHIELDS AVE 4907 S CALUMET AVE 4907 S CALUMET AVE 4409 S CALUMET AVE 4550 S LA SALLE ST | Owned by City | RM-5 RS-3 RM-5 RS-3 RM-5 RM-5 RM-5 RM-5 RM-5 RM-5 RM-5 RM-5 | 3 GRAND BOULEVARD 3 NEW CITY 3 GRAND BOULEVARD 3 FULLER PARK 3 DOUGLAS 3 WASHINGTON PARK 3 GRAND BOULEVARD 3 GRAND BOULEVARD 3 GRAND BOULEVARD 3 WASHINGTON PARK 3 ARMOUR SQUARE 4 FULLER PARK 3 GRAND BOULEVARD 3 TOUGLAS 4 GRAND BOULEVARD 3 ROMEN BOULEVARD 4 GRAND BOULEVARD 5 GRAND BOULEVARD 5 GRAND BOULEVARD 6 GRAND BOULEVARD 7 GRAND BOULEVARD | Partially Verified - Unverified - Unverified - Unverified - Partially Verified - Unverified - | |
| 20-03-200-007-0000 20-09-318-041-0000 20-10-207-022-0000 20-04-443-025-0000 17-34-313-008-0000 20-10-311-011-0000 20-10-202-019-0000 20-10-202-019-0000 20-10-305-047-0000 20-10-305-047-0000 20-303-414-030-0000 20-03-414-032-0000 20-03-414-032-0000 20-03-414-030-0000 20-03-203-027-0000 17-34-306-026-0000 20-03-203-027-0000 17-34-306-026-0000 20-03-118-018-0000 20-03-118-018-0000 20-03-118-018-0000 20-03-118-028-0000 20-03-118-028-0000 20-03-118-028-0000 20-03-118-028-0000 20-03-118-028-0000 20-03-118-028-0000 20-03-118-028-0000 20-03-118-028-0000 20-03-118-028-0000 20-03-118-028-0000 20-03-118-028-0000 20-03-118-028-0000 20-03-144-053-0000 | 3923 S DR MARTIN LUTHER KING JR DR 5340 S LOWE AVE 430 E 48TH PL 148 W SWANN ST 3706 S WABASH AVE 5337 S INDIANA AVE 4738 S ST LAWRENCE AVE 4451 S VINCENNES AVE 5645 S WENTWORTH AVE 5246 S CALUMET AVE 3723 S LA SALLE ST 5404 S SHIELDS AVE 4510 S VINCENNES AVE 4515 S VINCENNES AVE 4516 S INDIANA AVE 521 E OAKWOOD BLVD 3638 S WABASH AVE 4232 S CALUMET AVE 4325 S CALUMET AVE 4907 S CALUMET AVE 4907 S CALUMET AVE 4907 S CALUMET AVE 4505 S VABASH AVE 5550 S CALUMET AVE 5550 S LA SALLE ST 5426 S SHIELDS AVE | Owned by City | RM-5 RS-3 RM-5 RS-3 RM-5 RM-5 RM-5 B3-1 RM-5 RT-4 RS-3 RM-5 RM-5 RM-5 RM-5 RM-5 RM-5 RM-5 RM-5 | 3 GRAND BOULEVARD 3 NEW CITY 3 GRAND BOULEVARD 3 FULLER PARK 3 DOUGLAS 3 WASHINGTON PARK 3 GRAND BOULEVARD 3 GRAND BOULEVARD 3 ENGLEWOOD 3 WASHINGTON PARK 3 GRAND BOULEVARD 3 FULLER PARK 3 GRAND BOULEVARD 4 ENGLEWOOD 5 GRAND BOULEVARD 5 GRAND BOULEVARD 6 GRAND BOULEVARD 7 ENGLEWOOD 7 GRAND BOULEVARD 7 FULLER PARK | Partially Verified - | |
| 20-03-200-007-0000 20-09-318-041-0000 20-10-207-022-0000 20-04-443-025-0000 17-34-313-008-0000 20-10-311-011-0000 20-10-202-019-0000 20-13-409-007-0000 20-13-409-007-0000 20-13-305-047-0000 17-33-415-008-0000 20-03-414-032-0000 20-03-218-014-0000 20-03-203-207-0000 17-34-306-026-0000 20-03-218-014-0000 20-03-203-207-0000 20-03-218-014-0000 20-03-218-014-0000 20-03-218-014-0000 20-03-218-014-0000 20-03-218-014-0000 20-03-218-014-0000 20-03-218-014-0000 20-03-218-014-0000 20-03-218-014-0000 20-03-218-028-0000 20-03-218-028-0000 20-03-218-028-0000 20-03-218-028-0000 20-03-218-028-0000 20-03-218-028-0000 20-03-218-028-0000 20-03-218-028-0000 20-03-218-028-0000 20-03-218-028-0000 20-03-218-028-0000 20-03-218-028-0000 20-03-218-028-0000 20-03-218-028-0000 20-03-218-028-0000 20-03-218-028-0000 20-03-218-028-0000 20-03-218-028-0000 20-03-218-028-0000 | 3923 S DR MARTIN LUTHER KING JR DR 5340 S LOWE AVE 430 E 48TH PL 148 W SWANN ST 3706 S WABASH AVE 5337 S INDIANA AVE 4738 S ST LAWRENCE AVE 4451 S VINCENNES AVE 5645 S WENTWORTH AVE 5246 S CALUMET AVE 3723 S LA SALLE ST 5404 S SHELDS AVE 4510 S VINCENNES AVE 4816 S INDIANA AVE 4510 S VINCENNES AVE 4816 S INDIANA AVE 4232 S CALUMET AVE 4323 S CALUMET AVE 4336 S WABASH AVE 4232 S CALUMET AVE 4336 S SHELDS AVE 4409 S CALUMET AVE 5407 S CALUMET AVE 5407 S CALUMET AVE 5408 S SUMBASH AVE 5510 S CALUMET AVE 550 S CALUMET AVE 5500 S S S SHELDS AVE 5500 S S S SHELDS AVE | Owned by City | RM-5 RS-3 RM-5 RS-3 RM-5 RM-5 RM-5 RM-5 RM-5 RM-5 RM-5 RM-5 | 3 GRAND BOULEVARD 3 NEW CITY 3 GRAND BOULEVARD 3 FULLER PARK 3 DOUGLAS 3 WASHINGTON PARK 3 GRAND BOULEVARD 3 FULLER PARK 3 GRAND BOULEVARD 3 FULLER PARK 4 FULLER PARK 4 FULLER PARK 5 FULLER PARK 5 FULLER PARK | Partially Verified - Unverified - Unverified - Unverified - Partially Verified - | |
| 20-03-200-007-0000 20-09-318-041-0000 20-10-207-022-0000 20-04-443-025-0000 17-34-313-008-0000 20-10-202-019-0000 20-03-409-007-0000 20-10-305-047-0000 17-33-415-008-0000 20-10-305-047-0000 17-33-415-008-0000 20-03-414-032-0000 20-03-414-032-0000 20-10-305-047-0000 17-34-306-026-0000 20-03-21-20-30-20-30-20-30-20-30-20-30-20-30-20-30-20-30-20-30-20-30-20-30-20-30-20-30-20-30-20-30-30-20-30-30-20-30-30-20-30-30-20-30-30-20-30-30-30-30-30-30-30-30-30-30-30-30-30 | 3923 S DR MARTIN LUTHER KING JR DR 5340 S LOWE AVE 430 E 48TH PL 148 W SWANN ST 3706 S WABASH AVE 5337 S INDIANA AVE 4738 S ST LAWRENCE AVE 4451 S VINCENNES AVE 5645 S WENTWORTH AVE 5246 S CALUMET AVE 3723 S LA SALLE ST 5404 S SHIELDS AVE 4510 S VINCENNES AVE 4510 S VINCENNES AVE 4510 S VINCENNES AVE 4316 S INDIANA AVE 521 E OAKWOOD BLVD 3638 S WABASH AVE 4232 S CALUMET AVE 535 S 45TH ST 5134 S LOWE AVE 4907 S CALUMET AVE 4907 S CALUMET AVE 4409 S CALUMET AVE 4550 S LA SALLE ST 5426 S SHIELDS AVE 4509 S CAS SHIELDS AVE 4509 S CAS SHIELDS AVE 4509 S CAS SHIELDS AVE 550 S LA SALLE ST 5426 S SHIELDS AVE 5500 S LA SALLE ST 5426 S SHIELDS AVE 5500 S LA SALLE ST 5426 S SHIELDS AVE | Owned by City | RM-5 RS-3 RM-5 RS-3 RM-5 RM-5 RM-5 RM-5 RM-5 RM-5 RM-5 RM-5 | 3 GRAND BOULEVARD 3 NEW CITY 3 GRAND BOULEVARD 3 FULLER PARK 3 DOUGLAS 3 WASHINGTON PARK 3 GRAND BOULEVARD 3 GRAND BOULEVARD 3 GRAND BOULEVARD 3 WASHINGTON PARK 3 ARMOUR SQUARE 3 GRAND BOULEVARD 3 FULLER PARK 3 GRAND BOULEVARD 3 FULLER PARK 3 GRAND BOULEVARD 4 FULLER PARK 5 FULLER PARK 5 GRAND BOULEVARD | Partially Verified - Partially | |
| 20-03-200-007-0000 20-09-318-041-0000 20-10-207-022-0000 20-04-443-025-0000 17-34-313-008-0000 20-10-311-011-0000 20-10-202-019-0000 20-10-305-047-0000 20-10-305-047-0000 20-10-305-047-0000 20-33-414-032-0000 20-33-414-032-0000 20-33-414-032-0000 20-33-414-032-0000 20-33-414-032-0000 20-33-414-030-0000 20-33-414-030-0000 20-303-027-0000 17-34-306-026-0000 20-303-118-028-0000 20-03-118-018-0000 20-03-118-018-0000 20-03-118-028-0000 20-03-118-028-0000 20-03-118-028-0000 20-03-118-028-0000 20-03-118-028-0000 20-03-118-028-0000 20-03-118-028-0000 20-03-118-038-0000 20-03-118-038-0000 20-03-118-038-0000 20-03-118-038-0000 20-03-118-038-0000 20-03-118-038-0000 20-03-118-038-0000 20-03-118-038-0000 20-03-118-038-0000 20-03-118-038-0000 20-03-118-038-0000 20-03-118-038-0000 20-03-118-038-0000 | 3923 S DR MARTIN LUTHER KING JR DR 5340 S LOWE AVE 430 E 48TH PL 148 W SWANN ST 3706 S WABASH AVE 5337 S INDIANA AVE 4738 S ST LAWEENCE AVE 4451 S VINCENNES AVE 5645 S WENTWORTH AVE 5246 S CALUMET AVE 3723 S LA SALLE ST 5404 S SHIELDS AVE 4510 S VINCENNES AVE 4516 IS INDIANA AVE 521 E OAKWOOD BLVD 3638 S WABASH AVE 4223 S CALUMET AVE 4325 S CALUMET AVE 4097 S CALUMET AVE 4409 S CALUMET AVE 4409 S CALUMET AVE 4505 S W ABASH AVE 5500 S LA SALLE ST 5426 S SHIELDS AVE 5300 S PRINCETON AVE 5300 S PRINCETON AVE 4001 S CALUMET AVE | Owned by City | RM-5 RS-3 RM-5 RS-3 RM-5 RM-5 RM-5 B3-1 RM-5 RM-5 RM-5 RM-5 RM-5 RM-5 RM-5 RM-5 | 3 GRAND BOULEVARD 3 NEW CITY 3 GRAND BOULEVARD 3 FULLER PARK 3 DOUGLAS 3 WASHINGTON PARK 3 GRAND BOULEVARD 3 GRAND BOULEVARD 3 GRAND BOULEVARD 3 WASHINGTON PARK 4 ARMOUR SQUARE 4 FULLER PARK 5 GRAND BOULEVARD 5 GRAND BOULEVARD 6 GRAND BOULEVARD 7 FULLER PARK 7 FULLER PARK 7 FULLER PARK 7 FULLER PARK 7 GRAND BOULEVARD 7 GRAND BOULEVARD 7 GRAND BOULEVARD 7 FULLER PARK 7 GRAND BOULEVARD | Partially Verified - | |
| 20-03-200-007-0000 20-09-318-041-0000 20-10-207-022-0000 20-04-443-025-0000 17-34-313-008-0000 20-10-202-019-0000 20-03-409-007-0000 20-10-305-047-0000 17-33-415-008-0000 20-10-305-047-0000 17-33-415-008-0000 20-03-414-032-0000 20-03-414-032-0000 20-10-305-047-0000 17-34-306-026-0000 20-03-21-20-30-20-30-20-30-20-30-20-30-20-30-20-30-20-30-20-30-20-30-20-30-20-30-20-30-20-30-20-30-30-20-30-30-20-30-30-20-30-30-20-30-30-20-30-30-30-30-30-30-30-30-30-30-30-30-30 | 3923 S DR MARTIN LUTHER KING JR DR 5340 S LOWE AVE 430 E 48TH PL 148 W SWANN ST 3706 S WABASH AVE 5337 S INDIANA AVE 4738 S ST LAWRENCE AVE 4451 S VINCENNES AVE 5645 S WENTWORTH AVE 5246 S CALUMET AVE 3723 S LA SALLE ST 5404 S SHIELDS AVE 4510 S VINCENNES AVE 4510 S VINCENNES AVE 4510 S VINCENNES AVE 4316 S INDIANA AVE 521 E OAKWOOD BLVD 3638 S WABASH AVE 4232 S CALUMET AVE 535 S 45TH ST 5134 S LOWE AVE 4907 S CALUMET AVE 4907 S CALUMET AVE 4409 S CALUMET AVE 4550 S LA SALLE ST 5426 S SHIELDS AVE 4509 S CAS SHIELDS AVE 4509 S CAS SHIELDS AVE 4509 S CAS SHIELDS AVE 550 S LA SALLE ST 5426 S SHIELDS AVE 5500 S LA SALLE ST 5426 S SHIELDS AVE 5500 S LA SALLE ST 5426 S SHIELDS AVE | Owned by City | RM-5 RS-3 RM-5 RS-3 RM-5 RM-5 RM-5 RM-5 RM-5 RM-5 RM-5 RM-5 | 3 GRAND BOULEVARD 3 NEW CITY 3 GRAND BOULEVARD 3 FULLER PARK 3 DOUGLAS 3 WASHINGTON PARK 3 GRAND BOULEVARD 3 GRAND BOULEVARD 3 GRAND BOULEVARD 3 WASHINGTON PARK 3 ARMOUR SQUARE 3 GRAND BOULEVARD 3 FULLER PARK 3 GRAND BOULEVARD 3 FULLER PARK 3 GRAND BOULEVARD 4 FULLER PARK 5 FULLER PARK 5 GRAND BOULEVARD | Partially Verified - Partially | |
| 20-03-200-007-0000 20-09-318-041-0000 20-10-207-022-0000 20-04-443-025-0000 17-34-313-008-0000 20-10-311-011-0000 20-10-202-019-0000 20-10-305-047-0000 20-10-305-047-0000 20-10-305-047-0000 20-33-414-032-0000 20-33-414-032-0000 20-33-414-032-0000 20-33-414-032-0000 20-33-414-032-0000 20-33-414-030-0000 20-33-414-030-0000 20-303-027-0000 17-34-306-026-0000 20-303-118-028-0000 20-03-118-018-0000 20-03-118-018-0000 20-03-118-028-0000 20-03-118-028-0000 20-03-118-028-0000 20-03-118-028-0000 20-03-118-028-0000 20-03-118-028-0000 20-03-118-028-0000 20-03-118-038-0000 20-03-118-038-0000 20-03-118-038-0000 20-03-118-038-0000 20-03-118-038-0000 20-03-118-038-0000 20-03-118-038-0000 20-03-118-038-0000 20-03-118-038-0000 20-03-118-038-0000 20-03-118-038-0000 20-03-118-038-0000 20-03-118-038-0000 | 3923 S DR MARTIN LUTHER KING JR DR 5340 S LOWE AVE 430 E 48TH PL 148 W SWANN ST 3706 S WABASH AVE 5337 S INDIANA AVE 4738 S ST LAWEENCE AVE 4451 S VINCENNES AVE 5645 S WENTWORTH AVE 5246 S CALUMET AVE 3723 S LA SALLE ST 5404 S SHIELDS AVE 4510 S VINCENNES AVE 4516 IS INDIANA AVE 521 E OAKWOOD BLVD 3638 S WABASH AVE 4223 S CALUMET AVE 4325 S CALUMET AVE 4097 S CALUMET AVE 4409 S CALUMET AVE 4409 S CALUMET AVE 4505 S W ABASH AVE 5500 S LA SALLE ST 5426 S SHIELDS AVE 5300 S PRINCETON AVE 5300 S PRINCETON AVE 4001 S CALUMET AVE | Owned by City | RM-5 RS-3 RM-5 RS-3 RM-5 RM-5 RM-5 B3-1 RM-5 RM-5 RM-5 RM-5 RM-5 RM-5 RM-5 RM-5 | 3 GRAND BOULEVARD 3 NEW CITY 3 GRAND BOULEVARD 3 FULLER PARK 3 DOUGLAS 3 WASHINGTON PARK 3 GRAND BOULEVARD 3 GRAND BOULEVARD 3 GRAND BOULEVARD 3 WASHINGTON PARK 4 ARMOUR SQUARE 4 FULLER PARK 5 GRAND BOULEVARD 5 GRAND BOULEVARD 6 GRAND BOULEVARD 7 FULLER PARK 7 FULLER PARK 7 FULLER PARK 7 FULLER PARK 7 GRAND BOULEVARD 7 GRAND BOULEVARD 7 GRAND BOULEVARD 7 FULLER PARK 7 GRAND BOULEVARD | Partially Verified - | |
| 20-03-200-007-0000 20-09-318-041-0000 20-10-207-022-0000 20-04-443-025-0000 17-34-313-008-0000 20-10-310-11-011-0000 20-10-202-019-0000 20-03-409-007-0000 20-10-305-047-0000 17-33-415-008-0000 20-03-414-032-0000 20-03-414-032-0000 20-03-210-03-203-020-0000 17-34-306-026-0000 20-03-212-038-0000 20-03-212-038-0000 20-03-213-038-0000 20-03-213-038-0000 20-03-213-038-0000 20-03-213-038-0000 20-03-213-038-0000 20-03-213-038-0000 20-03-311-038-0000 20-03-311-038-0000 20-03-311-038-0000 20-03-311-038-0000 20-03-311-038-0000 20-03-311-038-0000 20-03-311-038-0000 20-03-311-038-0000 20-03-311-038-0000 20-03-318-038-0000 20-03-318-038-0000 20-03-318-038-0000 20-03-318-038-0000 20-03-318-038-0000 20-03-318-038-0000 20-03-318-038-00000 20-03-318-038-00000 20-03-318-06-029-00000 20-03-31-06-029-00000 20-03-31-06-029-00000 20-03-31-06-029-00000 20-03-31-06-029-00000 20-03-31-06-029-00000 20-03-31-06-029-00000 20-03-31-06-029-00000 20-03-31-06-029-00000 20-03-31-06-029-00000 20-03-31-06-029-00000 20-03-31-06-029-00000 20-03-31-06-029-00000 20-03-31-06-029-00000 20-03-31-06-029-00000 20-03-31-06-029-00000 20-03-31-06-029-00000 20-03-31-06-029-00000 | 3923 S DR MARTIN LUTHER KING JR DR 5340 S LOWE AVE 430 E 48TH PL 148 W SWANN ST 3706 S WABASH AVE 5337 S INDIANA AVE 4738 S ST LAWRENCE AVE 4451 S VINCENNES AVE 5645 S WENTWORTH AVE 5246 S CALUMET AVE 3723 S LA SALLE ST 5404 S SHIELDS AVE 4510 S VINCENNES AVE 4510 S VINCENNES AVE 4510 S VINCENNES AVE 4510 S VINCENNES AVE 4816 S INDIANA AVE 521 E OAKWOOD BLVD 3638 S WABASH AVE 4232 S CALUMET AVE 535 S SHIELDS AVE 4097 S CALUMET AVE 5542 S SHIELDS AVE 4409 S CALUMET AVE 5554 S SHIELDS AVE 4409 S CALUMET AVE 5550 S LA SALLE ST 5426 S SHIELDS AVE 5500 S PRINCETON AVE 4201 S CALUMET AVE 4355 W ATH ST 5426 S WHENDS AVE 5426 S WABASH AVE 4465 WABASH AVE 4261 S CALUMET AVE 4368 S CHAMPLAN AVE 4488 S CHAMPLAN AVE 4488 S CHAMPLAN AVE 4484 S S AWAPLAN AVE 4484 S CHAMPLAN AVE 4487 S STATE ST | Owned by City | RM-5 RS-3 RM-5 RS-3 RM-5 RM-5 RM-5 RM-5 RM-5 RM-5 RM-5 RM-5 | 3 GRAND BOULEVARD 3 NEW CITY 3 FULLER PARK 3 DOUGLAS 3 WASHINGTON PARK 3 GRAND BOULEVARD | Partially Verified - Partially | |
| 20-03-200-007-0000 20-09-318-041-0000 20-10-207-022-0000 20-04-443-025-0000 17-34-313-008-0000 20-10-311-011-0000 20-10-202-019-0000 20-10-305-047-0000 20-10-305-047-0000 20-33-414-032-0000 20-33-414-032-0000 20-33-414-032-0000 20-33-414-032-0000 20-33-414-032-0000 20-33-414-030-0000 20-33-414-030-0000 20-33-311-005-0000 20-33-31-005-0000 20-33-311-005-0000 20-33-311-005-0000 20-33-311-005-0000 20-03-118-028-0000 20-03-118-028-0000 20-03-118-028-0000 20-03-118-028-0000 20-03-118-03-0000 20-03-118-03-0000 20-03-118-03-0000 20-03-118-03-0000 20-03-118-03-0000 20-03-118-03-0000 20-03-118-03-0000 20-03-118-03-0000 20-03-118-03-0000 20-03-118-03-0000 20-03-118-03-0000 20-03-118-03-0000 20-03-118-03-0000 20-03-118-03-0000 20-03-118-03-0000 20-03-118-03-0000 20-03-118-03-0000 20-03-118-03-0000 20-03-118-04-05-0000 20-03-118-04-05-0000 20-03-118-04-05-0000 20-03-118-04-05-0000 20-03-118-04-0000 20-03-118-04-0000 | 3923 S DR MARTIN LUTHER KING JR DR 5340 S LOWE AVE 430 E 48TH PL 148 W SWANN ST 3706 S WABASH AVE 5337 S INDIANA AVE 4738 S ST LAWRENCE AVE 4451 S VINCENNES AVE 5645 S WENTWORTH AVE 5246 S CALUMET AVE 3723 S LA SALLE ST 5404 S SHIELDS AVE 4510 S VINCENNES AVE 4516 IS INDIANA AVE 521 E OAKWOOD BLVD 3638 S WABASH AVE 4232 S CALUMET AVE 4325 S CALUMET AVE 409 S CALUMET AVE 5505 S LA SALLE ST 5426 S SHIELDS AVE 5300 S PRINCETON AVE 4201 S CALUMET AVE 4308 S WABASH AVE 5300 S PRINCETON AVE 4201 S CALUMET AVE 4368 S WABASH AVE | Owned by City | RM-5 RS-3 RM-5 RS-3 RM-5 RM-5 RM-5 B3-1 RM-5 B3-1 RM-5 RM-5 RM-5 RM-5 RM-5 RM-5 RM-5 RM-5 | 3 GRAND BOULEVARD 3 NEW CITY 3 GRAND BOULEVARD 3 FULLER PARK 3 DOUGLAS 3 WASHINGTON PARK 3 GRAND BOULEVARD 3 GRAND BOULEVARD 3 GRAND BOULEVARD 3 ENGLEWOOD 3 WASHINGTON PARK 3 GRAND BOULEVARD 4 GRAND BOULEVARD 5 FULLER PARK 5 GRAND BOULEVARD 5 FULLER PARK 5 GRAND BOULEVARD 6 FULLER PARK 7 FULLER PARK 7 GRAND BOULEVARD | Partially Verified - | |
| 20-03-200-007-0000 20-09-318-041-0000 20-10-207-022-0000 20-04-443-025-0000 17-34-313-008-0000 20-10-310-011-011-0000 20-10-202-019-0000 20-13-409-007-0000 20-13-409-007-0000 20-13-409-007-0000 20-13-345-008-0000 20-03-414-032-0000 20-03-213-0000 20-03-213-0000 20-03-213-0000 20-03-213-0000 20-03-213-0000 20-03-213-0000 20-03-213-0000 20-03-213-0000 20-03-213-0000 20-03-213-0000 20-03-213-0000 20-03-213-0000 20-03-213-0000 20-03-213-0000 20-03-213-0000 20-03-213-0000 20-03-213-001-0000 20-03-213-001-0000 20-03-213-001-0000 20-03-213-001-0000 20-03-213-001-0000 20-03-418-048-0000 20-03-418-048-0000 20-03-418-048-0000 20-03-418-048-0000 20-03-418-048-0000 20-03-418-048-0000 20-03-418-048-0000 20-03-418-048-0000 20-03-418-048-0000 20-03-418-048-0000 20-03-418-048-0000 20-03-418-048-0000 20-03-418-048-0000 20-03-418-048-0000 20-03-418-048-0000 | 3923 S DR MARTIN LUTHER KING JR DR 5340 S LOWE AVE 430 E 48TH PL 148 W SWANN ST 3706 S WABASH AVE 5337 S INDIANA AVE 4738 S ST LAWRENCE AVE 44515 VINCENNES AVE 5645 S WENTWORTH AVE 5246 S CALUMET AVE 3723 S LA SALLE ST 5404 S SHELDS AVE 4510 S VINCENNES AVE 4816 S INDIANA AVE 521E OAKWOOD BLVD 3638 S WABASH AVE 4232 S CALUMET AVE 4232 S CALUMET AVE 4290 S CALUMET AVE 4510 S WINCENNES AVE 4409 S CALUMET AVE 4500 S S HIELDS AVE 4500 S S HIELDS AVE 4500 S S HIELDS AVE 4500 S S LA SALLE ST 542 S S HIELDS AVE 5500 S PRINCETON AVE 4409 S CALUMET AVE 4500 S PRINCETON AVE 4201 S CALUMET AVE 4500 S PRINCETON AVE 4201 S CALUMET AVE 4203 S PRINCETON AVE 4201 S CALUMET AVE 4363 S PRINCETON AVE 4548 S CHAMPILAIN AVE 4847 S STATE ST 4843 S PRINCETON AVE 5618 S LA SALLE ST | Owned by City | RM-5 RS-3 RM-5 RS-3 RM-5 RM-5 RM-5 RM-5 RM-5 RM-5 RM-5 RM-5 | 3 GRAND BOULEVARD 3 NEW CITY 3 GRAND BOULEVARD 3 FULLER PARK 3 DOUGLAS 3 WASHINGTON PARK 3 GRAND BOULEVARD 3 FULLER PARK 4 GRAND BOULEVARD 5 FULLER PARK 5 GRAND BOULEVARD 6 GRAND BOULEVARD 7 GRAND BOULEVARD | Partially Verified - Unverified - Partially Verified - | |
| 20-03-200-007-0000 20-09-318-041-0000 20-10-207-022-0000 20-04-443-025-0000 17-34-313-008-0000 20-10-311-011-0000 20-10-202-019-0000 20-16-204-028-0000 20-16-204-028-0000 20-16-204-028-0000 20-13-33-415-008-0000 20-09-414-032-0000 20-09-414-032-0000 20-03-414-030-0000 20-03-203-027-0000 17-34-306-026-0000 20-03-120-302-0000 20-03-120-0000 20-03-120-0000 20-03-118-026-0000 20-10-108-0000 20-09-416-087-0000 20-09-416-087-0000 20-09-416-087-0000 20-09-31-06-029-0000 20-03-31-06-029-0000 20-03-31-06-029-0000 20-03-31-06-029-0000 20-03-31-06-029-0000 20-03-31-06-029-0000 20-03-31-06-029-0000 20-03-31-06-029-0000 20-03-418-048-0000 20-03-418-048-0000 20-03-416-048-0000 20-03-416-048-0000 20-03-416-048-0000 20-03-416-048-0000 20-03-416-048-0000 20-03-16-024-0000 | 3923 S DR MARTIN LUTHER KING JR DR 5340 S LOWE AVE 430 E 48TH PL 148 W SWANN ST 3706 S WABASH AVE 5337 S INDIANA AVE 4738 S ST LAWRENCE AVE 4451 S VINCENNES AVE 5645 S WENTWORTH AVE 5246 S CALUMET AVE 3723 S LA SALLE ST 5404 S SHIELDS AVE 4510 S VINCENNES AVE 4521 S CALUMET AVE 4532 S SHIELDS AVE 4597 S CALUMET AVE 4490 S CALUMET AVE 4591 S CALUMET AVE 4591 S CALUMET AVE 4505 S LA SALLE ST 5426 S WABASH AVE 4536 S WABASH AVE 4536 S WABASH AVE 4536 S WABASH AVE 4536 S WABASH AVE 4548 S CHAMPLAIN AVE 4548 S CHAMPLAIN AVE 4548 S CHAMPLAIN AVE 4548 S S CHAMPLAIN AVE 4548 S S CHAMPLAIN AVE 4548 S S CHAMPLAIN AVE 45618 S LA SALLE ST 5659 S LA SALLE ST | Owned by City | RM-5 RS-3 RM-5 RS-3 RM-5 RM-5 RM-5 RM-5 RM-5 RM-5 RM-5 RM-5 | 3 GRAND BOULEVARD 3 NEW CITY 3 GRAND BOULEVARD 3 FULLER PARK 3 DOUGLAS 3 WASHINGTON PARK 3 GRAND BOULEVARD 3 GRAND BOULEVARD 3 GRAND BOULEVARD 3 ENGLEWOOD 3 WASHINGTON PARK 3 GRAND BOULEVARD 3 FOR AND BOULEVARD 3 FULLER PARK 4 GRAND BOULEVARD 3 FULLER PARK 5 GRAND BOULEVARD 5 FULLER PARK 6 GRAND BOULEVARD 7 FULLER PARK 7 GRAND BOULEVARD 7 GRAND BOULEVA | Partially Verified - Partially | |
| 20-03-200-007-0000 20-09-318-041-0000 20-10-207-022-0000 20-04-443-025-0000 17-34-313-008-0000 20-10-311-011-0000 20-10-202-019-0000 20-10-305-047-0000 20-10-305-047-0000 20-10-305-047-0000 20-3414-032-0000 20-3414-032-0000 20-3414-032-0000 20-3414-032-0000 20-3414-030-0000 20-32-302-7-0000 17-34-306-026-0000 20-33-311-002-0000 20-311-03-102-0000 20-311-03-102-0000 20-311-03-102-0000 20-302-040-0000 20-303-311-003-0000 20-303-311-003-0000 20-303-311-003-0000 20-303-311-003-0000 20-303-311-003-0000 20-303-311-003-0000 20-303-311-003-0000 20-303-311-003-0000 20-303-311-003-0000 20-303-311-003-0000 20-303-311-003-0000 20-303-311-003-0000 20-303-311-003-0000 20-303-311-003-0000 20-303-311-003-0000 20-303-311-003-0000 20-303-311-003-0000 20-303-311-003-0000 20-303-311-003-0000 20-303-311-003-0000 20-303-311-003-0000 20-303-311-003-0000 20-303-311-003-0000 20-303-311-003-0000 20-303-311-003-0000 20-303-311-003-0000 20-303-311-003-0000 20-303-311-003-0000 20-303-311-003-0000 20-303-311-003-0000 20-303-311-003-0000 20-303-311-003-0000 20-303-311-003-0000 20-303-311-003-0000 20-303-311-003-0000 20-303-311-003-0000 20-303-311-003-0000 20-303-311-003-0000 20-303-311-003-0000 20-303-311-003-0000 20-303-311-003-0000 20-303-311-003-0000 20-303-311-003-0000 20-303-311-003-0000 20-303-311-003-0000 20-303-311-003-0000 20-303-311-003-0000 20-303-311-003-0000 20-303-311-003-0000 20-303-311-003-0000 20-303-311-003-0000 20-303-311-003-0000 20-303-311-003-0000 20-303-311-003-0000 20-303-311-003-0000 20-303-311-003-0000 20-303-311-003-0000 20-303-311-003-0000 20-303-311-003-0000 20-303-311-003-0000 20-303-311-003-0000 20-303-311-003-0000 20-303-311-003-0000 | 3923 S DR MARTIN LUTHER KING JR DR 5340 S LOWE AVE 430 E 48TH PL 148 W SWANN ST 3706 S WABASH AVE 5337 S INDIANA AVE 4738 S ST LAWRENCE AVE 4451 S VINCENNES AVE 5645 S WENTWORTH AVE 5246 S CALUMET AVE 3723 S LA SALLE ST 5404 S SHIELDS AVE 4510 S VINCENNES AVE 4511 S TO SALLE ST 5134 S LOWE AVE 524 S S SHELDOS AVE 4007 S CALUMET AVE 4009 S CALUMET AVE 4009 S CALUMET AVE 4009 S CALUMET AVE 5500 S LA SALLE ST 5426 S SHELDOS AVE 5500 S PRINCETON AVE 4201 S CALUMET AVE 4361 S WABASH AVE 5488 S CHAMPLAIN AVE 4447 S STATE ST 4445 S PRINCETON AVE 5618 S LA SALLE ST 5659 S LA SALLE ST 5659 S LA SALLE ST | Owned by City | RM-5 RS-3 RM-5 RS-3 RM-5 RM-5 RM-5 RM-5 RM-5 RM-5 RM-5 RM-5 | 3 GRAND BOULEVARD 3 NEW CITY 3 GRAND BOULEVARD 3 FULLER PARK 3 DOUGLAS 3 WASHINGTON PARK 3 GRAND BOULEVARD 3 GRAND BOULEVARD 3 GRAND BOULEVARD 3 ENGLEWOOD 3 WASHINGTON PARK 3 GRAND BOULEVARD 4 GRAND BOULEVARD 5 GRAND BOULEVARD 7 ENGLEWOOD 7 FULLER PARK 7 FULLER PARK 8 GRAND BOULEVARD 9 FULLER PARK 9 GRAND BOULEVARD 9 GRAND BOULEVARD 9 GRAND BOULEVARD 1 GRAND BOULEVARD 2 GRAND BOULEVARD 3 GRAND BOULEVARD | Partially Verified - | |
| 20-03-200-007-0000 20-09-318-041-0000 20-10-207-022-0000 20-04-443-025-0000 17-34-313-008-0000 20-10-202-019-0000 20-10-202-019-0000 20-10-202-019-0000 20-10-305-047-0000 20-10-305-047-0000 20-10-305-047-0000 20-3141-032-0000 20-3141-032-0000 20-3141-030-0000 20-3141-030-0000 20-312-038-0000 20-312-038-0000 20-312-038-0000 20-312-038-0000 20-31-31-005-0000 20-31-31-005-0000 20-03-118-028-0000 20-03-118-028-0000 20-03-118-028-0000 20-03-118-028-0000 20-03-118-028-0000 20-03-118-028-0000 20-03-118-028-0000 20-03-118-028-0000 20-03-118-028-0000 20-03-118-028-0000 20-03-118-028-0000 20-03-118-028-0000 20-03-118-028-0000 20-03-118-028-0000 20-03-118-028-0000 20-03-118-028-0000 20-03-118-028-0000 20-03-118-028-0000 20-03-118-048-0000 20-03-118-048-0000 20-03-118-048-0000 20-03-118-048-0000 20-03-118-048-0000 20-10-106-042-0000 20-16-204-050-0000 20-16-205-016-0000 20-16-205-016-0000 20-13-310-027-0000 | 3923 S DR MARTIN LUTHER KING JR DR 5340 S LOWE AVE 430 E 48TH PL 148 W SWANN ST 3706 S WABASH AVE 5337 S INDIANA AVE 4738 S ST LAWRENCE AVE 4451 S VINCENNES AVE 5645 S WENTWORTH AVE 5246 S CALUMET AVE 3723 S LA SALLE ST 5404 S SHIELDS AVE 4510 S VINCENNES AVE 4510 S VINCENNES AVE 4510 S VINCENNES AVE 4510 S VINCENNES AVE 4516 S INDIANA AVE 521 E OAKWOOD BLVD 3638 S WABASH AVE 4232 S CALUMET AVE 4323 S CALUMET AVE 4390 S SALUS SHIELDS AVE 4409 S CALUMET AVE 4509 S S LA SALLE ST 5559 S LA SALLE ST 5509 S PRINCETON AVE 4201 S CALUMET AVE 4201 S CALUMET AVE 4306 S WABASH AVE 421 S CALUMET AVE 4328 S CHAMPLAIN AVE 4434 S CHAMPLAIN AVE 4445 S PRINCETON AVE 4545 S PRINCETON AVE 4546 S CALUMET AVE | Owned by City | RM-5 RS-3 RM-5 RS-3 RM-5 RM-5 RM-5 RM-5 RM-5 RM-5 RM-5 RM-5 | 3 GRAND BOULEVARD 3 NEW CITY 3 FULLER PARK 3 DOUGLAS 3 WASHINGTON PARK 3 GRAND BOULEVARD 4 GRAND BOULEVARD 5 GRAND BOULEVARD 5 GRAND BOULEVARD 5 GRAND BOULEVARD 6 GRAND BOULEVARD 7 GRAND BOULEVARD | Partially Verified - Partially | |
| 20-03-200-007-0000 20-09-318-041-0000 20-10-207-022-0000 20-04-443-025-0000 17-34-313-008-0000 20-10-311-011-0000 20-10-202-019-0000 20-10-305-047-0000 20-10-305-047-0000 20-10-305-047-0000 20-3414-032-0000 20-3414-032-0000 20-3414-032-0000 20-3414-032-0000 20-3414-030-0000 20-32-302-7-0000 17-34-306-026-0000 20-33-311-002-0000 20-311-03-102-0000 20-311-03-102-0000 20-311-03-102-0000 20-302-040-0000 20-303-311-003-0000 20-303-311-003-0000 20-303-311-003-0000 20-303-311-003-0000 20-303-311-003-0000 20-303-311-003-0000 20-303-311-003-0000 20-303-311-003-0000 20-303-311-003-0000 20-303-311-003-0000 20-303-311-003-0000 20-303-311-003-0000 20-303-311-003-0000 20-303-311-003-0000 20-303-311-003-0000 20-303-311-003-0000 20-303-311-003-0000 20-303-311-003-0000 20-303-311-003-0000 20-303-311-003-0000 20-303-311-003-0000 20-303-311-003-0000 20-303-311-003-0000 20-303-311-003-0000 20-303-311-003-0000 20-303-311-003-0000 20-303-311-003-0000 20-303-311-003-0000 20-303-311-003-0000 20-303-311-003-0000 20-303-311-003-0000 20-303-311-003-0000 20-303-311-003-0000 20-303-311-003-0000 20-303-311-003-0000 20-303-311-003-0000 20-303-311-003-0000 20-303-311-003-0000 20-303-311-003-0000 20-303-311-003-0000 20-303-311-003-0000 20-303-311-003-0000 20-303-311-003-0000 20-303-311-003-0000 20-303-311-003-0000 20-303-311-003-0000 20-303-311-003-0000 20-303-311-003-0000 20-303-311-003-0000 20-303-311-003-0000 20-303-311-003-0000 20-303-311-003-0000 20-303-311-003-0000 20-303-311-003-0000 20-303-311-003-0000 20-303-311-003-0000 20-303-311-003-0000 20-303-311-003-0000 20-303-311-003-0000 20-303-311-003-0000 20-303-311-003-0000 20-303-311-003-0000 20-303-311-003-0000 | 3923 S DR MARTIN LUTHER KING JR DR 5340 S LOWE AVE 430 E 48TH PL 148 W SWANN ST 3706 S WABASH AVE 5337 S INDIANA AVE 4738 S ST LAWRENCE AVE 44515 VINCENNES AVE 54615 S WENTWORTH AVE 5246 S CALUMET AVE 3723 S LA SALLE ST 5404 S SHIELDS AVE 4510 S VINCENNES AVE 4511 S VINCENNES AVE 4512 S CALUMET AVE 4323 S CALUMET AVE 4323 C SCALUMET AVE 409 S CALUMET AVE 409 S CALUMET AVE 409 S CALUMET AVE 5500 S LA SALLE ST 5426 S SHIELDS AVE 5300 S PRINCETON AVE 4510 S CHAUMET AVE 4548 S CHAMPLAIN AVE 4548 S CHAMPLAIN AVE 4548 S CHAMPLAIN AVE 4548 S CHAMPLAIN AVE 5618 S LA SALLE ST 5659 S LA SALLE ST 56428 S INDIANA AVE | Owned by City | RM-5 RS-3 RM-5 RS-3 RM-5 RM-5 RM-5 RM-5 RM-5 RM-5 RM-5 RM-5 | 3 GRAND BOULEVARD 3 NEW CITY 3 GRAND BOULEVARD 3 FULLER PARK 3 DOUGLAS 3 WASHINGTON PARK 3 GRAND BOULEVARD 3 GRAND BOULEVARD 3 GRAND BOULEVARD 3 ENGLEWOOD 3 WASHINGTON PARK 3 GRAND BOULEVARD 4 GRAND BOULEVARD 5 GRAND BOULEVARD 5 FULLER PARK 5 GRAND BOULEVARD 6 GRAND BOULEVARD 7 FULLER PARK 7 FULLER PARK 7 FULLER PARK 8 GRAND BOULEVARD 9 GRAND BOULEVARD 9 GRAND BOULEVARD 1 GRAND BOULEVARD 1 GRAND BOULEVARD 1 GRAND BOULEVARD 1 GRAND BOULEVARD 2 GRAND BOULEVARD 3 GRAND BOULEVARD 3 GRAND BOULEVARD 4 GRAND BOULEVARD 5 GRAND BOULEVARD 5 GRAND BOULEVARD 6 GRAND BOULEVARD 7 GRAND BOULEVARD | Partially Verified - Partially | |
| 20-03-200-007-0000 20-09-318-041-0000 20-10-207-022-0000 20-04-443-025-0000 17-34-313-008-0000 20-10-202-019-0000 20-10-202-019-0000 20-10-202-019-0000 20-10-305-047-0000 20-10-305-047-0000 20-10-305-047-0000 20-3141-032-0000 20-3141-032-0000 20-3141-030-0000 20-3141-030-0000 20-312-038-0000 20-312-038-0000 20-312-038-0000 20-312-038-0000 20-31-31-005-0000 20-31-31-005-0000 20-03-118-028-0000 20-03-118-028-0000 20-03-118-028-0000 20-03-118-028-0000 20-03-118-028-0000 20-03-118-028-0000 20-03-118-028-0000 20-03-118-028-0000 20-03-118-028-0000 20-03-118-028-0000 20-03-118-028-0000 20-03-118-028-0000 20-03-118-028-0000 20-03-118-028-0000 20-03-118-028-0000 20-03-118-028-0000 20-03-118-028-0000 20-03-118-028-0000 20-03-118-048-0000 20-03-118-048-0000 20-03-118-048-0000 20-03-118-048-0000 20-03-118-048-0000 20-10-106-042-0000 20-16-204-050-0000 20-16-205-016-0000 20-16-205-016-0000 20-13-310-027-0000 | 3923 S DR MARTIN LUTHER KING JR DR 5340 S LOWE AVE 430 E 48TH PL 148 W SWANN ST 3706 S WABASH AVE 5337 S INDIANA AVE 4738 S ST LAWRENCE AVE 4451 S VINCENNES AVE 5645 S WENTWORTH AVE 5246 S CALUMET AVE 3723 S LA SALLE ST 5404 S SHIELDS AVE 4510 S VINCENNES AVE 4510 S VINCENNES AVE 4510 S VINCENNES AVE 4510 S VINCENNES AVE 4516 S INDIANA AVE 521 E OAKWOOD BLVD 3638 S WABASH AVE 4232 S CALUMET AVE 4323 S CALUMET AVE 4390 S SALUS SHIELDS AVE 4409 S CALUMET AVE 4509 S S LA SALLE ST 5559 S LA SALLE ST 5509 S PRINCETON AVE 4201 S CALUMET AVE 4306 S WABASH AVE 4518 S CHAMPLAIN AVE 4548 S CHAMPLAIN AVE 4545 S STATE ST 4555 S LA SALLE ST 5559 S LA SALLE ST | Owned by City | RM-5 RS-3 RM-5 RS-3 RM-5 RM-5 RM-5 RM-5 RM-5 RM-5 RM-5 RM-5 | 3 GRAND BOULEVARD 3 NEW CITY 3 FULLER PARK 3 DOUGLAS 3 WASHINGTON PARK 3 GRAND BOULEVARD 4 GRAND BOULEVARD 5 GRAND BOULEVARD 5 GRAND BOULEVARD 5 GRAND BOULEVARD 6 GRAND BOULEVARD 7 GRAND BOULEVARD | Partially Verified - Partially | |
| 20-03-200-007-0000 20-03-18-041-0000 20-10-207-022-0000 20-04-443-025-0000 17-34-313-008-0000 20-10-311-011-0000 20-10-202-019-0000 20-10-305-047-0000 20-10-305-047-0000 20-10-305-047-0000 20-03-414-032-0000 20-03-414-032-0000 20-03-414-032-0000 20-03-414-030-0000 20-03-418-014-0000 20-03-203-027-0000 17-34-306-026-0000 20-03-118-026-0000 20-03-118-026-0000 20-03-118-026-0000 20-03-118-028-0000 20-03-118-028-0000 20-03-118-028-0000 20-03-118-028-0000 20-03-118-028-0000 20-03-118-028-0000 20-03-118-028-0000 20-03-118-028-0000 20-03-118-028-0000 20-03-118-028-0000 20-03-118-028-0000 20-03-118-028-0000 20-03-118-028-0000 20-03-118-028-0000 20-03-118-028-0000 20-03-118-028-0000 20-03-118-038-0000 20-03-118-038-0000 20-03-118-038-0000 20-03-118-038-0000 20-03-118-038-0000 20-03-118-038-0000 20-03-118-038-0000 20-03-118-038-0000 20-03-118-038-0000 20-03-118-038-0000 20-03-118-038-0000 20-03-118-038-0000 20-03-118-038-0000 20-03-118-038-0000 20-03-118-038-0000 20-03-118-038-0000 20-03-118-038-0000 20-03-118-038-0000 20-03-118-038-0000 20-03-118-038-0000 20-03-118-038-0000 | 3923 S DR MARTIN LUTHER KING JR DR 5340 S LOWE AVE 430 E 48TH PL 148 W SWANN ST 3706 S WABASH AVE 5337 S INDIANA AVE 4738 S ST LAWRENCE AVE 44515 VINCENNES AVE 54615 S WENTWORTH AVE 5246 S CALUMET AVE 3723 S LA SALLE ST 5404 S SHIELDS AVE 4510 S VINCENNES AVE 4511 S VINCENNES AVE 4512 S CALUMET AVE 4323 S CALUMET AVE 4323 C SCALUMET AVE 409 S CALUMET AVE 409 S CALUMET AVE 409 S CALUMET AVE 5500 S LA SALLE ST 5426 S SHIELDS AVE 5300 S PRINCETON AVE 4510 S CHAUMET AVE 4548 S CHAMPLAIN AVE 4548 S CHAMPLAIN AVE 4548 S CHAMPLAIN AVE 4548 S CHAMPLAIN AVE 5618 S LA SALLE ST 5659 S LA SALLE ST 56428 S INDIANA AVE | Owned by City | RM-5 RS-3 RM-5 RS-3 RM-5 RM-5 RM-5 RM-5 RM-5 RM-5 RM-5 RM-5 | 3 GRAND BOULEVARD 3 NEW CITY 3 GRAND BOULEVARD 3 FULLER PARK 3 DOUGLAS 3 WASHINGTON PARK 3 GRAND BOULEVARD 3 GRAND BOULEVARD 3 GRAND BOULEVARD 3 ENGLEWOOD 3 WASHINGTON PARK 3 GRAND BOULEVARD 4 GRAND BOULEVARD 5 GRAND BOULEVARD 5 FULLER PARK 5 GRAND BOULEVARD 6 GRAND BOULEVARD 7 FULLER PARK 7 FULLER PARK 7 FULLER PARK 8 GRAND BOULEVARD 9 GRAND BOULEVARD 9 GRAND BOULEVARD 1 GRAND BOULEVARD 1 GRAND BOULEVARD 1 GRAND BOULEVARD 1 GRAND BOULEVARD 2 GRAND BOULEVARD 3 GRAND BOULEVARD 3 GRAND BOULEVARD 4 GRAND BOULEVARD 5 GRAND BOULEVARD 5 GRAND BOULEVARD 6 GRAND BOULEVARD 7 GRAND BOULEVARD | Partially Verified - Partially | |
| 20-03-200-007-0000 20-09-318-041-0000 20-10-207-022-0000 20-04-443-025-0000 17-34-313-008-0000 20-10-202-019-0000 20-10-202-019-0000 20-10-202-019-0000 20-10-305-047-0000 20-10-305-047-0000 20-10-305-047-0000 20-3141-032-0000 20-3141-032-0000 20-3141-030-0000 20-3141-030-0000 20-312-038-0000 20-312-038-0000 20-312-038-0000 20-312-038-0000 20-31-31-005-0000 20-31-31-005-0000 20-31-31-005-0000 20-31-31-005-0000 20-31-31-005-0000 20-31-31-005-0000 20-31-31-005-0000 20-31-31-005-0000 20-31-31-005-0000 20-31-31-005-0000 20-31-31-005-0000 20-09-414-053-0000 20-09-414-053-0000 20-09-414-053-0000 20-09-416-087-0000 20-03-118-048-0000 20-03-118-048-0000 20-10-106-042-0000 20-16-204-050-0000 20-16-204-050-0000 20-16-205-016-0000 20-16-205-016-0000 20-10-305-043-0000 20-16-10-10-0000 20-16-205-016-0000 20-16-205-016-0000 20-16-205-016-0000 20-16-205-016-0000 20-16-205-016-0000 20-16-205-016-0000 20-16-205-016-0000 20-16-205-016-0000 20-16-205-016-0000 20-16-205-016-0000 20-16-205-016-0000 20-16-205-016-0000 20-16-205-016-0000 20-16-205-016-0000 20-16-205-016-0000 | 3923 S DR MARTIN LUTHER KING JR DR 5340 S LOWE AVE 430 E 48TH PL 148 W SWANN ST 3706 S WABASH AVE 5337 S INDIANA AVE 4738 S ST LAWRENCE AVE 4451 S VINCENNES AVE 5645 S WENTWORTH AVE 5246 S CALUMET AVE 3723 S LA SALLE ST 5404 S SHIELDS AVE 4510 S VINCENNES AVE 4510 S VINCENNES AVE 4510 S VINCENNES AVE 4510 S VINCENNES AVE 4516 S INDIANA AVE 521 E OAKWOOD BLVD 3638 S WABASH AVE 4232 S CALUMET AVE 432 S CALUMET AVE 4390 S CALUMET AVE 4390 S CALUMET AVE 4409 S CALUMET AVE 4409 S CALUMET AVE 4409 S CALUMET AVE 4510 S SHIELDS AVE 5500 S PRINCETON AVE 4201 S CALUMET AVE 4201 S CALUMET AVE 4361 S WABASH AVE 4251 S CALUMET AVE 4361 S SHIELDS AVE 5406 S SHIELDS AVE 5500 S PRINCETON AVE 4201 S CALUMET AVE 4363 S CHAMPLAIN AVE 4445 S CALUMET AVE 4548 S CHAMPLAIN AVE 4548 S CHAMPLAIN AVE 4548 S CALUMET AVE 5659 S LA SALLE ST | Owned by City | RM-5 RS-3 RM-5 RS-3 RM-5 RM-5 RM-5 RM-5 RM-5 RM-5 RM-5 RM-5 | 3 GRAND BOULEVARD 3 NEW CITY 3 GRAND BOULEVARD 3 FULLER PARK 3 DOUGLAS 3 WASHINGTON PARK 3 GRAND BOULEVARD 4 GRAND BOULEVARD 5 GRAND BOULEVARD 5 GRAND BOULEVARD 6 GRAND BOULEVARD 7 FULLER PARK 7 GRAND BOULEVARD | Partially Verified - Partially | |
| 20-03-200-007-0000 20-03-18-041-0000 20-10-207-022-0000 20-04-443-025-0000 17-34-313-008-0000 20-10-311-011-0000 20-10-202-019-0000 20-10-305-047-0000 20-10-305-047-0000 20-10-305-047-0000 20-03-414-032-0000 20-03-414-032-0000 20-03-414-032-0000 20-03-414-032-0000 20-03-418-014-0000 20-03-203-027-0000 17-34-306-026-0000 20-03-118-026-0000 20-03-118-026-0000 20-03-118-026-0000 20-03-118-028-0000 20-03-118-028-0000 20-03-118-028-0000 20-03-118-028-0000 20-03-118-028-0000 20-03-118-028-0000 20-03-118-028-0000 20-03-118-028-0000 20-03-118-028-0000 20-03-118-028-0000 20-03-118-028-0000 20-03-118-038-0000 20-03-118-038-0000 20-03-118-038-0000 20-03-118-038-0000 20-03-118-038-0000 20-03-118-038-0000 20-03-118-038-0000 20-03-118-038-0000 20-03-118-038-0000 20-03-118-038-0000 20-03-118-038-0000 20-03-118-038-0000 20-03-118-038-0000 20-03-118-038-0000 20-03-118-038-0000 20-03-118-038-0000 20-03-118-038-0000 20-03-118-038-0000 20-03-118-038-0000 20-03-118-038-0000 20-03-118-038-0000 20-03-118-038-0000 20-03-118-038-0000 20-03-118-038-0000 20-03-118-038-0000 20-03-118-038-0000 20-03-118-038-0000 20-03-118-038-0000 20-03-118-038-0000 20-03-118-038-0000 20-03-118-038-0000 20-03-118-038-0000 20-03-118-038-0000 | 3923 S DR MARTIN LUTHER KING JR DR 5340 S LOWE AVE 430 E 48TH PL 148 W SWANN ST 3706 S WABASH AVE 5337 S INDIANA AVE 4738 S ST LAWRENCE AVE 4451 S VINCENNES AVE 5645 S WENTWORTH AVE 5246 S CALUMET AVE 3723 S LA SALE ST 5404 S SHIELDS AVE 4510 S VINCENNES AVE 4511 S VINCENNES AVE 4516 S INDIANA AVE 521 E OAKWOOD BLVD 3638 S WABASH AVE 4232 S CALUMET AVE 4325 S CALUMET AVE 4907 S CALUMET AVE 4907 S CALUMET AVE 4097 S CALUMET AVE 4097 S CALUMET AVE 5500 S LA SALE ST 5426 S SHIELDS AVE 5300 S PRINCETON AVE 4036 S WABASH AVE 4548 S CHAMPLAIN AVE 4548 S CHAMPLAIN AVE 4548 S CHAMPLAIN AVE 4548 S CHAMPLAIN AVE 4548 S PRINCETON AVE 5618 S LA SALLE ST 5659 S LA SALLE ST 5659 S LA SALLE ST 5424 S CALUMET AVE 5648 S LA SALLE ST 5544 S CALUMET AVE 5648 S LA SALLE ST 5544 S CALUMET AVE 5648 S LA SALLE ST 5544 S CALUMET AVE 5648 S LA SALLE ST 5544 S CALUMET AVE 5648 S LA SALLE ST 5544 S CALUMET AVE | Owned by City | RM-5 RS-3 RM-5 RS-3 RM-5 RM-5 RM-5 RM-5 RM-5 RM-5 RM-5 RM-5 | 3 GRAND BOULEVARD 3 NEW CITY 3 GRAND BOULEVARD 3 FULLER PARK 3 DOUGLAS 3 WASHINGTON PARK 3 GRAND BOULEVARD 3 GRAND BOULEVARD 3 GRAND BOULEVARD 3 ENGLEWOOD 3 WASHINGTON PARK 3 GRAND BOULEVARD 4 GRAND BOULEVARD 5 ENGLEWOOD 5 GRAND BOULEVARD 6 GRAND BOULEVARD 7 FULLER PARK 7 FULLER PARK 7 FULLER PARK 8 GRAND BOULEVARD 9 FULLER PARK 9 GRAND BOULEVARD 1 GRAND BOULEVARD 1 GRAND BOULEVARD 1 GRAND BOULEVARD 2 GRAND BOULEVARD 3 GRAND BOULEVARD 4 GRAND BOULEVARD 5 GRAND BOULEVARD 6 GRAND BOULEVARD 7 FULLER PARK 8 GRAND BOULEVARD 9 GRAND B | Partially Verified - Partially | |
| 20-03-200-007-0000 20-09-318-041-0000 20-10-207-022-0000 20-04-443-025-0000 17-34-313-008-0000 20-10-311-011-0000 20-10-202-019-0000 20-10-305-047-0000 20-10-305-047-0000 20-10-305-047-0000 20-33-414-032-0000 20-33-414-032-0000 20-33-414-032-0000 20-33-414-032-0000 20-33-414-030-0000 20-33-414-030-0000 20-33-21-0000 20-33-11-0000 20-33-21-0000 20-33-21-0000 20-33-311-005-0000 20-33-311-005-0000 20-03-118-018-0000 20-03-118-018-0000 20-03-118-018-0000 20-03-118-018-0000 20-03-118-018-0000 20-03-118-018-0000 20-03-118-018-0000 20-03-118-018-0000 20-03-118-018-0000 20-03-118-018-0000 20-03-118-018-0000 20-03-118-018-0000 20-03-118-018-0000 20-03-118-018-0000 20-03-118-018-0000 20-03-118-018-0000 20-03-118-018-0000 20-03-118-018-0000 20-03-118-018-0000 20-03-118-018-0000 20-10-106-042-0000 20-10-303-021-0000 20-10-303-021-0000 20-10-303-043-0000 20-03-111-011-0000 20-16-204-066-0000 20-03-111-011-0000 20-03-111-011-0000 20-03-111-011-0000 20-03-111-011-0000 20-03-111-011-0000 20-03-111-011-0000 20-03-111-011-0000 | 3923 S DR MARTIN LUTHER KING JR DR 5340 S LOWE AVE 430 E 48TH PL 148 W SWANN ST 3706 S WABASH AVE 5337 S INDIANA AVE 4738 S ST LAWRENCE AVE 4451 S VINCENNES AVE 5645 S WENTWORTH AVE 5246 S CALUMET AVE 3723 S LA SALLE ST 5404 S SHIELDS AVE 4510 S VINCENNES AVE 4511 S TO SALLE ST 5134 S LOWE AVE 5242 S SHELDOS AVE 4409 S CALUMET AVE 4409 S CALUMET AVE 4409 S CALUMET AVE 4505 S W ASTALE ST 5500 S LA SALLE ST 5426 S SHELDOS AVE 4701 S CALUMET AVE 4701 S CALUMET AVE 4701 S CALUMET AVE 4701 S CALUMET AVE 4703 S WABASH AVE 5618 S LA SALLE ST 5659 S LA SALLE ST 5446 S CHAMPLAIN AVE 5418 S LA SALLE ST 5446 S CALUMET AVE 5648 S LA SALLE ST 5724 S CALUMET AVE 5648 S LA SALLE ST 5724 S CALUMET AVE | Owned by City | RM-5 RS-3 RM-5 RS-3 RM-5 RM-5 RM-5 RM-5 RM-5 RM-5 RM-5 RM-5 | 3 GRAND BOULEVARD 3 NEW CITY 3 GRAND BOULEVARD 3 FULLER PARK 3 DOUGLAS 3 WASHINGTON PARK 3 GRAND BOULEVARD 3 GRAND BOULEVARD 3 GRAND BOULEVARD 3 ENGLEWOOD 3 WASHINGTON PARK 4 ARMOUR SQUARE 5 GRAND BOULEVARD 5 GRAND BOULEVARD 6 GRAND BOULEVARD 7 GRAND BOULEVARD 7 GRAND BOULEVARD 8 GRAND BOULEVARD 9 GRAND BOULEVARD 9 GRAND BOULEVARD 10 GRAND BOULEVARD 11 GRAND BOULEVARD 12 GRAND BOULEVARD 13 GRAND BOULEVARD 14 GRAND BOULEVARD 15 GRAND BOULEVARD 16 GRAND BOULEVARD 17 GRAND BOULEVARD 18 GRAND BOULEVARD 18 FULLER PARK 18 GRAND BOULEVARD 19 GRAND BOULEVARD 10 GRAND BOULEVARD 11 GRAN | Partially Verified - Partially | |
| 20-03-200-007-0000 20-09-318-041-0000 20-10-207-022-0000 20-04-443-025-0000 17-34-313-008-0000 20-10-202-019-0000 20-10-202-019-0000 20-10-202-019-0000 20-10-305-047-0000 20-10-305-047-0000 20-10-305-047-0000 20-3141-032-0000 20-3141-032-0000 20-3141-030-0000 20-3141-030-0000 20-312-038-0000 20-312-038-0000 20-312-038-0000 20-312-038-0000 20-31-31-005-0000 20-31-31-005-0000 20-31-31-005-0000 20-31-31-005-0000 20-31-31-005-0000 20-31-31-005-0000 20-31-31-005-0000 20-31-31-005-0000 20-31-31-005-0000 20-31-31-005-0000 20-31-31-005-0000 20-31-31-005-0000 20-31-31-005-0000 20-31-31-005-0000 20-31-31-005-0000 20-31-31-005-0000 20-31-31-005-0000 20-31-31-005-0000 20-31-31-005-0000 20-31-31-005-0000 20-31-31-005-0000 20-31-31-005-0000 20-31-31-005-0000 20-31-31-005-0000 20-31-31-005-0000 20-31-31-005-0000 20-31-31-005-0000 20-31-31-005-0000 20-31-31-005-0000 20-31-31-005-0000 20-31-31-005-0000 20-31-31-005-0000 20-31-31-005-0000 20-31-31-005-0000 20-31-31-005-0000 20-31-31-005-0000 20-31-31-005-0000 20-31-31-005-0000 20-31-31-005-0000 20-31-31-005-0000 20-31-31-005-0000 20-31-31-005-0000 20-31-31-005-0000 20-31-31-005-0000 20-31-31-005-0000 20-31-31-005-0000 20-31-31-005-0000 20-31-31-005-0000 20-31-31-005-0000 20-31-31-005-0000 20-31-31-005-0000 20-31-31-005-0000 20-31-31-005-0000 20-31-31-005-0000 20-31-31-005-0000 20-31-31-005-0000 20-31-31-005-0000 20-31-31-005-0000 20-31-31-005-0000 20-31-31-005-0000 20-31-31-005-0000 20-31-31-005-0000 20-31-31-005-0000 20-31-31-005-0000 20-31-31-005-0000 20-31-31-005-0000 20-31-31-005-0000 20-31-31-005-0000 20-31-31-005-0000 20-31-31-005-0000 20-31-31-005-0000 20-31-31-005-0000 20-31-31-005-0000 20-31-305-0000 20-31-305-0000 20-31-305-0000 | 3923 S DR MARTIN LUTHER KING JR DR 5340 S LOWE AVE 430 E 48TH PL 148 W SWANN ST 3706 S WABASH AVE 5337 S INDIANA AVE 4738 S ST LAWRENCE AVE 4451 S VINCENNES AVE 5645 S WENTWORTH AVE 5246 S CALUMET AVE 3723 S LA SALLE ST 5404 S SHIELDS AVE 4510 S VINCENNES AVE 4816 S INDIANA AVE 5211 E OAKWOOD BLVD 3638 S WABASH AVE 4232 S CALUMET AVE 4323 S CALUMET AVE 4324 S SHIELDS AVE 43907 S CALUMET AVE 43907 S CALUMET AVE 4409 S CALUMET AVE 4409 S CALUMET AVE 4500 S S HIELDS AVE 4409 S CALUMET AVE 4500 S S HIELDS AVE 4409 S CALUMET AVE 4500 S PRINCETON AVE 4201 S CALUMET AVE 4303 S WABASH AVE 4546 S WABASH AVE 4558 S CHAMPLAIN AVE 4545 S STATE ST 4446 S CALUMET AVE 4531 S PRINCETON AVE 4545 S PRINCETON AVE 4545 S PRINCETON AVE 4546 S CALUMET AVE 4545 S PRINCETON AVE 4546 S CALUMET AVE 4545 S PRINCETON AVE 4546 S CALUMET AVE 4547 S STATE ST 4446 S CALUMET AVE 4548 S CHAMPLAIN AVE 4549 S PRINCETON AVE 4540 S PRINCETON AVE 4540 S PRINCETON AVE 4540 S PRINCETON AVE | Owned by City | RM-5 RS-3 RM-5 RS-3 RM-5 RM-5 RM-5 RM-5 RM-5 RM-5 RM-5 RM-5 | 3 GRAND BOULEVARD 3 NEW CITY 3 GRAND BOULEVARD 3 FULLER PARK 3 DOUGLAS 3 WASHINGTON PARK 3 GRAND BOULEVARD 4 GRAND BOULEVARD 5 GRAND BOULEVARD 5 GRAND BOULEVARD 6 GRAND BOULEVARD 7 GRAND BOULE | Partially Verified - Unverified - | |
| 20-03-200-007-0000 20-03-18-041-0000 20-10-207-022-0000 20-04-443-025-0000 17-34-313-008-0000 20-10-311-011-0000 20-10-202-019-0000 20-10-305-047-0000 20-10-305-047-0000 20-10-305-047-0000 20-33-414-032-0000 20-33-414-032-0000 20-33-414-032-0000 20-33-414-032-0000 20-33-414-030-0000 20-33-414-030-0000 20-33-14-030-0000 20-33-13-062-0000 20-33-13-062-0000 20-33-13-06-20-0000 20-33-13-0000 20-33-13-0000 20-33-13-0000 20-33-13-0000 20-33-13-00000 20-33-13-0000 20-33-13-0000 20-33-13-0000 20-33-13-0000 20-33-13-0000 20-33-13-0000 20-33-13-0000 20-33-13-0000 20-33-13-0000 20-33-13-0000 20-33-13-0000 20-33-13-0000 20-33-13-0000 20-33-13-0000 20-33-13-0000 20-33-13-0000 20-33-13-0000 20-33-13-0000 20-33-13-0000 20-33-13-0000 20-33-13-0000 20-33-13-0000 20-33-13-0000 20-13-13-01-0000 20-13-13-027-0000 20-13-13-027-0000 20-13-31-035-043-0000 20-13-13-040-0600000 20-13-13-09000 20-13-13-010000 20-13-13-010000 20-13-13-029-0000 20-13-13-029-0000 20-13-13-029-0000 20-13-13-029-0000 20-13-13-029-0000 20-13-13-029-0000 20-13-13-029-0000 20-13-13-029-0000 20-13-13-029-0000 20-13-13-029-0000 20-13-13-029-0000 20-13-13-029-0000 20-13-13-029-0000 20-13-13-029-0000 20-13-13-029-0000 20-13-13-029-0000 20-13-13-029-0000 20-13-13-029-0000 20-13-13-029-0000 20-13-13-029-0000 20-13-13-029-0000 20-13-13-029-0000 20-13-13-029-0000 20-13-13-029-0000 20-13-13-029-0000 20-13-13-029-0000 20-13-13-029-0000 20-13-13-029-0000 20-13-13-029-0000 20-13-13-029-0000 20-13-13-029-0000 | 3923 S DR MARTIN LUTHER KING JR DR 5340 S LOWE AVE 430 E 48TH PL 148 W SWANN ST 3706 S WABASH AVE 5337 S INDIANA AVE 4738 S ST LAWRENCE AVE 4451 S VINCENNES AVE 5645 S WENTWORTH AVE 5246 S CALUMET AVE 3723 S LA SALLE ST 5404 S SHIELDS AVE 4510 S VINCENNES AVE 4516 S INDIANA AVE 521 E OAKWOOD BLVD 3638 S WABASH AVE 4232 S CALUMET AVE 4325 S CALUMET AVE 4325 S CALUMET AVE 4409 S CALUMET AVE 4409 S CALUMET AVE 4409 S CALUMET AVE 5500 S LA SALLE ST 5426 S SHIELDS AVE 5300 S PRINCETON AVE 4538 S CHAMPLAIN AVE 4548 S IN SALLE ST 5465 S ALLE ST 5476 S SALLE ST 5477 S SALLE ST 5477 S SALLE ST 5478 S SALLE ST 5478 S SALLE ST 5578 S SALLE | Owned by City | RM-5 RS-3 RM-5 RS-3 RM-5 RM-5 RM-5 RM-5 RM-5 RM-5 RM-5 RM-5 | 3 GRAND BOULEVARD 3 NEW CITY 3 GRAND BOULEVARD 3 FULLER PARK 3 DOUGLAS 3 WASHINGTON PARK 3 GRAND BOULEVARD 3 GRAND BOULEVARD 3 GRAND BOULEVARD 3 ENGLEWOOD 3 WASHINGTON PARK 3 GRAND BOULEVARD 4 GRAND BOULEVARD 5 ENGLEWOOD 5 GRAND BOULEVARD 6 GRAND BOULEVARD 7 FULLER PARK 7 FULLER PARK 7 FULLER PARK 8 GRAND BOULEVARD 9 GRAND BOULEVARD 9 GRAND BOULEVARD 1 GRAND BOULEVARD 1 GRAND BOULEVARD 1 GRAND BOULEVARD 2 GRAND BOULEVARD 3 GRAND BOULEVARD 4 GRAND BOULEVARD 5 GRAND BOULEVARD 6 GRAND BOULEVARD 7 | Partially Verified - Unverified - Partially Verified - Unverified - Partially Verified | |
| 20-03-200-007-0000 20-09-318-041-0000 20-10-207-022-0000 20-04-443-025-0000 17-34-313-008-0000 20-10-311-011-0000 20-10-302-011-00100 20-10-305-047-0000 20-10-305-047-0000 20-33-414-032-0000 20-33-414-032-0000 20-33-414-032-0000 20-33-414-030-0000 20-33-414-030-0000 20-33-414-030-0000 20-33-218-010-0000 20-33-218-018-018-018-018-018-018-018-018-018-0 | 3923 S DR MARTIN LUTHER KING JR DR 5340 S LOWE AVE 430 E 48TH PL 148 W SWANN ST 3706 S WABASH AVE 5337 S INDIANA AVE 4738 S ST LAWRENCE AVE 4451 S VINCENNES AVE 5465 S WENTWORTH AVE 5246 S CALUMET AVE 3723 S LA SALLE ST 5404 S SHIELDS AVE 4510 S VINCENNES AVE 4511 S VINCENNES AVE 4512 S CALUMET AVE 4512 S CALUMET AVE 4523 E CALUMET AVE 4523 S CALUMET AVE 4697 S CALUMET AVE 4697 S CALUMET AVE 4697 S CALUMET AVE 4698 S WABASH AVE 5500 S LA SALLE ST 5426 S SHIELDS AVE 5500 S PRINCETON AVE 4201 S CALUMET AVE 4201 S CALUMET AVE 4201 S CALUMET AVE 4203 S WABASH AVE 5505 S LA SALLE ST 5509 S LA SALLE ST 5524 S CALUMET AVE 5648 S LA SALLE ST 5525 S PRINCETON AVE 4460 S PRINCETON AVE 4460 S PRINCETON AVE 5446 S PRINCETON AVE 5446 S PRINCETON AVE 5446 S PRINCETON AVE 5446 S PRINCETON AVE 5440 S PRINCETON AVE 5440 S PRINCETON AVE 5440 S PRINCETON AVE 5440 S PRINCETON AVE | Owned by City | RM-5 RS-3 RM-5 RS-3 RM-5 RM-5 RM-5 RM-5 RM-5 RM-5 RM-5 RM-5 | 3 GRAND BOULEVARD 3 NEW CITY 3 GRAND BOULEVARD 3 FULLER PARK 3 DOUGLAS 3 WASHINGTON PARK 3 GRAND BOULEVARD 4 GRAND BOULEVARD 5 GRAND BOULEVARD 5 GRAND BOULEVARD 7 GRAND BOULEVARD 7 GRAND BOULEVARD 8 GRAND BOULEVARD 9 GRAND BOULEVARD 9 GRAND BOULEVARD 1 GRAND BOULEVARD 1 FULLER PARK 1 FULLER PARK 2 GRAND BOULEVARD 3 GRAND BOULEVARD 3 GRAND BOULEVARD 4 GRAND BOULEVARD 5 GRAND BOULEVARD 6 GRAND BOULEVARD 7 G | Partially Verified - Unverified - Unverified - Unverified - Unverified - Partially Verified - Unverified - Unverif | |
| 20-03-200-007-0000 20-09-318-041-0000 20-10-207-022-0000 20-04-443-025-0000 17-34-313-008-0000 20-10-310-011-010000 20-10-202-019-0000 20-10-305-047-0000 20-10-305-047-0000 20-10-305-047-0000 20-10-305-047-0000 20-3141-032-0000 20-3141-032-0000 20-3141-032-0000 20-3141-032-0000 20-312-038-0000 20-312-038-0000 20-312-038-0000 20-312-038-0000 20-31-31-005-0000 20-31-31-005-0000 20-31-31-005-0000 20-31-31-005-0000 20-31-31-005-0000 20-31-31-005-0000 20-31-31-005-0000 20-31-31-005-0000 20-31-31-005-0000 20-31-31-005-0000 20-31-31-005-0000 20-31-31-005-0000 20-31-31-005-0000 20-31-31-005-0000 20-31-31-005-0000 20-31-31-005-0000 20-31-31-005-0000 20-31-31-005-0000 20-31-31-005-0000 20-31-31-005-0000 20-31-31-005-0000 20-31-31-005-0000 20-31-31-005-0000 20-31-31-005-0000 20-31-31-005-0000 20-31-31-005-0000 20-31-31-005-0000 20-31-31-005-0000 20-31-31-005-0000 20-31-31-005-0000 20-31-31-005-0000 20-31-31-005-0000 20-31-31-005-0000 20-31-31-005-0000 20-31-31-005-0000 20-31-31-005-0000 20-31-31-005-0000 20-31-31-005-0000 20-31-31-005-0000 20-31-31-005-0000 20-31-31-005-0000 20-31-31-005-0000 20-31-31-005-0000 20-31-31-005-0000 20-31-31-005-0000 20-31-31-005-0000 20-31-31-005-0000 20-31-31-005-0000 20-31-31-005-0000 20-31-31-005-0000 20-31-31-005-0000 20-31-31-005-0000 20-31-31-005-0000 20-31-31-005-0000 20-31-31-005-0000 20-31-31-005-0000 20-31-31-005-0000 20-31-31-005-0000 20-31-31-005-0000 20-31-31-005-0000 20-31-31-005-0000 20-31-31-005-0000 20-31-31-005-0000 20-31-31-005-0000 20-31-31-005-0000 20-31-31-005-0000 20-31-31-005-0000 20-31-31-005-0000 20-31-31-005-0000 20-31-31-005-0000 20-31-31-005-0000 20-31-31-005-0000 20-31-31-005-0000 20-31-31-005-0000 20-31-31-005-0000 20-31-31-005-0000 20-31-31-005-0000 20-31-31-005-0000 20-31-31-005-0000 20-31-31-005-0000 20-31-31-005-0000 20-31-31-005-0000 20-31-31-005-0000 20-31-31-005-0000000000000000000000000000 | 3923 S DR MARTIN LUTHER KING JR DR 5340 S LOWE AVE 430 E 48TH PL 148 W SWANN ST 3706 S WABASH AVE 5337 S INDIANA AVE 4738 S ST LAWRENCE AVE 4451 S VINCENNES AVE 5645 S WENTWORTH AVE 5246 S CALUMET AVE 5246 S CALUMET AVE 4310 S VINCENNES AVE 4816 S INDIANA AVE 4310 S VINCENNES AVE 4816 S INDIANA AVE 521 E OAKWOOD BLVD 3638 S WABASH AVE 4232 S CALUMET AVE 4323 S CALUMET AVE 4390 S CALUMET AVE 4390 S SHIELDS AVE 4409 S CALUMET AVE 4510 S SHIELDS AVE 4511 S SHIELDS AVE 4511 S SHIELDS AVE 4512 S SHIELDS AVE 4513 S SHIELDS AVE 5500 S PRINCETON AVE 4513 S PRINCETON AVE 4514 S STATE ST 4515 S LA SALLE ST 5559 S LA SALLE ST 5524 S CALUMET AVE 5248 S INDIANA AVE 4047 S CALUMET AVE 5248 S INDIANA AVE 4040 S PRINCETON AVE 4460 S PRINCETON AVE 4460 S PRINCETON AVE 5405 S PRINCETON AVE | Owned by City | RM-5 RS-3 RM-5 RS-3 RM-5 RM-5 RM-5 RM-5 RM-5 RM-5 RM-5 RM-5 | 3 GRAND BOULEVARD 3 NEW CITY 3 GRAND BOULEVARD 3 FULLER PARK 3 DOUGLAS 3 WASHINGTON PARK 3 GRAND BOULEVARD 4 GRAND BOULEVARD 5 FULLER PARK 5 GRAND BOULEVARD 6 GRAND BOULEVARD 7 GRAND BOULEVARD | Partially Verified - Unverified - Unverifi | |
| 20-03-200-007-0000 20-09-318-041-0000 20-10-207-022-0000 20-04-443-025-0000 17-34-313-008-0000 20-10-311-011-0000 20-10-202-019-0000 20-10-305-047-0000 20-10-305-047-0000 20-10-305-047-0000 20-33-414-032-0000 20-33-414-032-0000 20-33-414-032-0000 20-33-414-032-0000 20-33-414-030-0000 20-33-414-030-0000 20-33-414-030-0000 20-31-33-415-026-0000 20-31-33-415-026-0000 20-31-31-0000 20-31-31-0000 20-31-31-0000 20-31-31-0000 20-31-31-0000 20-31-31-0000 20-31-31-0000 20-31-31-0000 20-31-31-0000 20-31-31-0000 20-31-31-0000 20-31-31-0000 20-31-31-0000 20-31-31-0000 20-31-31-0000 20-31-31-0000 20-31-31-0000 20-31-31-0000 20-31-31-0000 20-31-31-0000 20-31-31-0000 20-31-31-0000 20-31-31-0000 20-31-31-0000 20-31-31-0000 20-31-31-0000 20-31-31-0000 20-31-31-0000 20-31-31-0000 20-31-31-0000 20-31-31-0000 20-31-31-0000 20-31-31-0000 20-31-31-0000 20-31-31-0000 20-31-31-0000 20-31-31-0000 20-31-31-0000 20-31-0000 20-31-0000 20-31-0000 20-31-0000 20-31-0000 20-31-0000 20-31-0000 20-31-0000 20-31-0000 20-31-0000 20-31-0000 20-31-0000 20-31-0000 20-31-0000 20-31-0000 20-31-0000 20-31-00000 20-31-00000 20-31-00000 20-31-00000 20-31-00000 20-31-00000 20-31-00000 20-31-00000 20-31-00000 | 3923 S DR MARTIN LUTHER KING JR DR 5340 S LOWE AVE 430 E 48TH PL 148 W SWANN ST 3706 S WABASH AVE 5337 S INDIANA AVE 4738 S ST LAWRENCE AVE 4451 S VINCENNES AVE 5645 S WENTWORTH AVE 5246 S CALUMET AVE 3723 S LA SALLE ST 5404 S SHIELDS AVE 4510 S VINCENNES AVE 4516 IS INDIANA AVE 521 E OAKWOOD BLVD 3638 S WABASH AVE 4232 S CALUMET AVE 4325 S CALUMET AVE 4325 S CALUMET AVE 4409 S CALUMET AVE 4409 S CALUMET AVE 4409 S CALUMET AVE 5300 S PRINCETON AVE 4510 S WABASH AVE 5300 S PRINCETON AVE 4510 S VARABSH AVE 4548 S CHAMPLAIN AVE 4548 S IN SALLE ST 5549 S A SALLE ST 5426 S SHINCETON AVE 5404 S CALUMET AVE 5404 S RUMET AVE 5404 S RUMET AVE 5404 S PRINCETON AVE 5405 S PRINCETON AVE | Owned by City | RM-5 RS-3 RM-5 RS-3 RM-5 RM-5 RM-5 RM-5 RM-5 RM-5 RM-5 RM-5 | 3 GRAND BOULEVARD 3 NEW CITY 3 GRAND BOULEVARD 3 FULLER PARK 3 DOUGLAS 3 WASHINGTON PARK 3 GRAND BOULEVARD 4 GRAND BOULEVARD 5 GRAND BOULEVARD 7 GRAND BOULEVARD 8 GRAND BOULEVARD 9 GRAND BOULEVARD 9 GRAND BOULEVARD 1 GRAND BOULEVARD 1 FULLER PARK 1 GRAND BOULEVARD 1 FULLER PARK 2 GRAND BOULEVARD 3 GRAND BOULEVARD 3 GRAND BOULEVARD 4 GRAND BOULEVARD 5 GRAND BOULEVARD 6 GRAND BOULEVARD 7 G | Partially Verified - Unverified | |
| 20-03-200-007-0000 20-09-318-041-0000 20-10-207-022-0000 20-04-443-025-0000 17-34-313-008-0000 20-10-310-011-010000 20-10-202-019-0000 20-10-305-047-0000 20-10-305-047-0000 20-10-305-047-0000 20-10-305-047-0000 20-3141-032-0000 20-3141-032-0000 20-3141-032-0000 20-3141-032-0000 20-312-038-0000 20-312-038-0000 20-312-038-0000 20-312-038-0000 20-31-31-005-0000 20-31-31-005-0000 20-31-31-005-0000 20-31-31-005-0000 20-31-31-005-0000 20-31-31-005-0000 20-31-31-005-0000 20-31-31-005-0000 20-31-31-005-0000 20-31-31-005-0000 20-31-31-005-0000 20-31-31-005-0000 20-31-31-005-0000 20-31-31-005-0000 20-31-31-005-0000 20-31-31-005-0000 20-31-31-005-0000 20-31-31-005-0000 20-31-31-005-0000 20-31-31-005-0000 20-31-31-005-0000 20-31-31-005-0000 20-31-31-005-0000 20-31-31-005-0000 20-31-31-005-0000 20-31-31-005-0000 20-31-31-005-0000 20-31-31-005-0000 20-31-31-005-0000 20-31-31-005-0000 20-31-31-005-0000 20-31-31-005-0000 20-31-31-005-0000 20-31-31-005-0000 20-31-31-005-0000 20-31-31-005-0000 20-31-31-005-0000 20-31-31-005-0000 20-31-31-005-0000 20-31-31-005-0000 20-31-31-005-0000 20-31-31-005-0000 20-31-31-005-0000 20-31-31-005-0000 20-31-31-005-0000 20-31-31-005-0000 20-31-31-005-0000 20-31-31-005-0000 20-31-31-005-0000 20-31-31-005-0000 20-31-31-005-0000 20-31-31-005-0000 20-31-31-005-0000 20-31-31-005-0000 20-31-31-005-0000 20-31-31-005-0000 20-31-31-005-0000 20-31-31-005-0000 20-31-31-005-0000 20-31-31-005-0000 20-31-31-005-0000 20-31-31-005-0000 20-31-31-005-0000 20-31-31-005-0000 20-31-31-005-0000 20-31-31-005-0000 20-31-31-005-0000 20-31-31-005-0000 20-31-31-005-0000 20-31-31-005-0000 20-31-31-005-0000 20-31-31-005-0000 20-31-31-005-0000 20-31-31-005-0000 20-31-31-005-0000 20-31-31-005-0000 20-31-31-005-0000 20-31-31-005-0000 20-31-31-005-0000 20-31-31-005-0000 20-31-31-005-0000 20-31-31-005-0000 20-31-31-005-0000 20-31-31-005-0000000000000000000000000000 | 3923 S DR MARTIN LUTHER KING JR DR 5340 S LOWE AVE 430 E 48TH PL 148 W SWANN ST 3706 S WABASH AVE 5337 S INDIANA AVE 4738 S ST LAWRENCE AVE 4451 S VINCENNES AVE 5465 S WENTWORTH AVE 5246 S CALUMET AVE 3723 S LA SALLE ST 5404 S SHIELDS AVE 4510 S VINCENNES AVE 4516 S S WABASH AVE 4223 S CALUMET AVE 4323 S CALUMET AVE 4409 S CALUMET AVE 4409 S CALUMET AVE 4409 S CALUMET AVE 4510 S VINCENDS AVE 5500 S PRINCETON AVE 4201 S CALUMET AVE 4201 S CALUMET AVE 4305 S WABASH AVE 5500 S PRINCETON AVE 4518 S CHAMPLAIN AVE 4548 S CALUMET AVE 5698 S LA SALLE ST 5699 S LA SALLE ST 5244 S CALUMET AVE 5648 S LA SALLE ST 5234 S CALUMET AVE 5648 S LA SALLE ST 5245 S PRINCETON AVE 4460 S PRINCETON AVE | Owned by City | RM-5 RS-3 RM-5 RS-3 RM-5 RM-5 RM-5 RM-5 RM-5 RM-5 RM-5 RM-5 | 3 GRAND BOULEVARD 3 NEW CITY 3 GRAND BOULEVARD 3 FULLER PARK 3 DOUGLAS 3 WASHINGTON PARK 3 GRAND BOULEVARD 4 GRAND BOULEVARD 5 FULLER PARK 5 GRAND BOULEVARD 6 GRAND BOULEVARD 7 GRAND BOULEVARD | Partially Verified - Partially | |
| 20-03-200-007-0000 20-09-318-041-0000 20-10-207-022-0000 20-04-443-025-0000 17-34-313-008-0000 20-10-311-011-0000 20-10-202-019-0000 20-10-305-047-0000 20-10-305-047-0000 20-10-305-047-0000 20-33-414-032-0000 20-33-414-032-0000 20-33-414-032-0000 20-33-414-032-0000 20-33-414-030-0000 20-33-414-030-0000 20-33-414-030-0000 20-31-33-415-026-0000 20-31-33-415-026-0000 20-31-31-0000 20-31-31-0000 20-31-31-0000 20-31-31-0000 20-31-31-0000 20-31-31-0000 20-31-31-0000 20-31-31-0000 20-31-31-0000 20-31-31-0000 20-31-31-0000 20-31-31-0000 20-31-31-0000 20-31-31-0000 20-31-31-0000 20-31-31-0000 20-31-31-0000 20-31-31-0000 20-31-31-0000 20-31-31-0000 20-31-31-0000 20-31-31-0000 20-31-31-0000 20-31-31-0000 20-31-31-0000 20-31-31-0000 20-31-31-0000 20-31-31-0000 20-31-31-0000 20-31-31-0000 20-31-31-0000 20-31-31-0000 20-31-31-0000 20-31-31-0000 20-31-31-0000 20-31-31-0000 20-31-31-0000 20-31-31-0000 20-31-0000 20-31-0000 20-31-0000 20-31-0000 20-31-0000 20-31-0000 20-31-0000 20-31-0000 20-31-0000 20-31-0000 20-31-0000 20-31-0000 20-31-0000 20-31-0000 20-31-0000 20-31-0000 20-31-00000 20-31-00000 20-31-00000 20-31-00000 20-31-00000 20-31-00000 20-31-00000 20-31-00000 20-31-00000 | 3923 S DR MARTIN LUTHER KING JR DR 5340 S LOWE AVE 430 E 48TH PL 148 W SWANN ST 3706 S WABASH AVE 5337 S INDIANA AVE 4738 S ST LAWRENCE AVE 4451 S VINCENNES AVE 5645 S WENTWORTH AVE 5246 S CALUMET AVE 3723 S LA SALLE ST 5404 S SHIELDS AVE 4510 S VINCENNES AVE 4516 IS INDIANA AVE 521 E OAKWOOD BLVD 3638 S WABASH AVE 4232 S CALUMET AVE 4325 S CALUMET AVE 4325 S CALUMET AVE 4409 S CALUMET AVE 4409 S CALUMET AVE 4409 S CALUMET AVE 5300 S PRINCETON AVE 4510 S WABASH AVE 5300 S PRINCETON AVE 4510 S VARABSH AVE 4548 S CHAMPLAIN AVE 4548 S IN SALLE ST 5549 S A SALLE ST 5426 S SHINCETON AVE 5404 S CALUMET AVE 5404 S RUMET AVE 5404 S RUMET AVE 5404 S PRINCETON AVE 5405 S PRINCETON AVE | Owned by City | RM-5 RS-3 RM-5 RS-3 RM-5 RM-5 RM-5 RM-5 RM-5 RM-5 RM-5 RM-5 | 3 GRAND BOULEVARD 3 NEW CITY 3 GRAND BOULEVARD 3 FULLER PARK 3 DOUGLAS 3 WASHINGTON PARK 3 GRAND BOULEVARD 4 GRAND BOULEVARD 5 GRAND BOULEVARD 7 GRAND BOULEVARD 8 GRAND BOULEVARD 9 GRAND BOULEVARD 9 GRAND BOULEVARD 1 GRAND BOULEVARD 1 FULLER PARK 1 GRAND BOULEVARD 1 FULLER PARK 2 GRAND BOULEVARD 3 GRAND BOULEVARD 3 GRAND BOULEVARD 4 GRAND BOULEVARD 5 GRAND BOULEVARD 6 GRAND BOULEVARD 7 G | Partially Verified - Unverified | |
| 20-03-200-007-0000 20-09-318-041-0000 20-10-207-022-0000 20-04-443-025-0000 17-34-313-008-0000 20-10-311-011-0000 20-10-302-011-00100 20-10-305-047-0000 20-10-305-047-0000 20-33-414-032-0000 20-33-414-032-0000 20-33-414-032-0000 20-33-414-030-0000 20-33-414-030-0000 20-33-414-030-0000 20-33-112-031-0000 20-33-11-0000 20-33-11-0000 20-33-11-0000 20-33-11-0000 20-33-11-005-0000 20-33-11-005-0000 20-33-11-005-0000 20-33-11-005-0000 20-33-11-005-0000 20-33-11-005-0000 20-33-11-005-0000 20-33-11-005-0000 20-33-11-005-0000 20-33-11-005-0000 20-33-11-005-0000 20-33-11-005-0000 20-33-11-005-0000 20-33-11-005-0000 20-33-11-005-0000 20-33-11-005-0000 20-33-11-005-0000 20-33-11-005-0000 20-33-11-005-0000 20-33-11-005-0000 20-33-11-005-0000 20-33-11-005-0000 20-33-11-005-0000 20-16-204-056-0000 20-16-204-056-0000 20-16-205-015-0000 20-16-204-056-0000 20-10-305-043-0000 20-09-411-010-0000 20-09-411-025-0000 20-09-411-025-0000 20-09-411-026-0000 20-09-417-026-0000 20-09-417-026-0000 20-09-318-049-0000 20-09-318-049-0000 20-09-318-049-0000 20-09-318-049-0000 20-09-318-049-0000 20-09-318-049-0000 20-09-318-049-0000 20-09-318-049-0000 20-09-318-049-0000 20-09-318-049-0000 20-09-318-049-0000 20-09-318-049-0000 20-09-318-049-0000 20-09-318-049-0000 20-09-318-049-0000 20-09-318-049-0000 20-09-318-049-0000 20-09-318-049-0000 20-09-318-049-0000 20-09-318-049-0000 20-09-318-049-0000 20-09-318-049-0000 20-09-318-049-0000 20-09-318-049-0000 20-09-318-049-0000 20-09-318-049-0000 20-09-318-049-0000 20-09-318-049-0000 20-09-318-049-0000 | 3923 S DR MARTIN LUTHER KING JR DR 5340 S LOWE AVE 430 E 48TH PL 148 W SWANN ST 3706 S WABASH AVE 5337 S INDIANA AVE 4738 S ST LAWRENCE AVE 4451 S VINCENNES AVE 5465 S WENTWORTH AVE 5246 S CALUMET AVE 3723 S LA SALLE ST 5404 S SHIELDS AVE 4510 S VINCENNES AVE 4516 S S WABASH AVE 4223 S CALUMET AVE 4323 S CALUMET AVE 4409 S CALUMET AVE 4409 S CALUMET AVE 4409 S CALUMET AVE 4510 S VINCENDS AVE 5500 S PRINCETON AVE 4201 S CALUMET AVE 4201 S CALUMET AVE 4305 S WABASH AVE 5500 S PRINCETON AVE 4518 S CHAMPLAIN AVE 4548 S CALUMET AVE 5698 S LA SALLE ST 5699 S LA SALLE ST 5244 S CALUMET AVE 5648 S LA SALLE ST 5234 S CALUMET AVE 5648 S LA SALLE ST 5245 S PRINCETON AVE 4460 S PRINCETON AVE | Owned by City | RM-5 RS-3 RM-5 RS-3 RM-5 RM-5 RM-5 RM-5 RM-5 RM-5 RM-5 RM-5 | 3 GRAND BOULEVARD 3 NEW CITY 3 GRAND BOULEVARD 3 FULLER PARK 3 DOUGLAS 3 WASHINGTON PARK 3 GRAND BOULEVARD 3 GRAND BOULEVARD 3 GRAND BOULEVARD 3 ENGLEWOOD 3 WASHINGTON PARK 4 ARMOUR SQUARE 5 GRAND BOULEVARD 5 GRAND BOULEVARD 6 GRAND BOULEVARD 7 GRAND BOULEVARD 8 GRAND BOULEVARD 9 GRAND BOULEVARD 9 GRAND BOULEVARD 10 GRAND BOULEVARD 11 GRAND BOULEVARD 12 GRAND BOULEVARD 13 GRAND BOULEVARD 14 GRAND BOULEVARD 15 GRAND BOULEVARD 16 GRAND BOULEVARD 17 GRAND BOULEVARD 18 GRA | Partially Verified - Partially | |
| 20-03-200-007-0000 20-09-318-041-0000 20-10-207-022-0000 20-04-443-025-0000 17-34-313-008-0000 20-10-311-011-0000 20-10-202-019-0000 20-16-204-028-0000 20-16-204-028-0000 20-10-305-047-0000 17-33-415-008-0000 20-09-414-032-0000 20-09-414-032-0000 20-03-314-030-0000 20-03-314-030-0000 20-03-314-030-0000 20-03-314-030-0000 20-03-314-030-0000 20-03-314-030-0000 20-03-314-030-0000 20-03-314-030-0000 20-03-314-030-0000 20-03-314-030-0000 20-03-314-030-0000 20-03-3118-028-0000 20-03-3118-028-0000 20-03-310-0000 20-03-310-0000 20-03-310-0000 20-03-310-0000 20-03-310-0000 20-03-310-0000 20-03-310-0000 20-03-310-0000 20-03-310-0000 20-03-310-0000 20-03-310-0000 20-03-310-0000 20-03-310-0000 20-03-310-0000 20-03-310-0000 20-03-310-0000 20-03-310-0000 20-03-310-0000 20-03-310-0000 20-03-310-0000 20-03-310-0000 20-03-310-0000 20-03-310-0000 20-03-310-0000 20-03-310-0000 20-03-310-0000 20-03-310-0000 20-03-310-0000 20-03-310-0000 20-03-310-0000 20-03-310-0000 20-03-310-0000 20-03-310-0000 20-03-310-0000 20-03-310-0000 20-03-310-0000 20-03-310-0000 20-03-310-0000 20-03-310-0000 20-03-310-0000 20-03-310-0000 20-03-310-0000 20-03-310-0000 20-03-310-0000 20-03-310-0000 20-03-310-0000 20-03-310-0000 20-03-310-0000 20-03-310-0000 20-03-310-0000 20-03-310-0000 20-03-310-0000 20-03-310-0000 20-03-310-0000 20-03-310-0000 20-03-310-0000 20-03-310-0000 20-03-310-0000 20-03-310-0000 20-03-310-0000 20-03-310-0000 20-03-310-0000 20-03-310-0000 20-03-310-0000 20-03-310-00000 20-03-310-0000 20-03-310-0000 20-03-310-0000 20-03-310-0000 20-03-310-0000 20-03-310-0000 20-03-310-0000 20-03-310-0000 20-03-310-0000 20-03-310-0000 20-03-310-0000 20-03-310-0000 20-03-310-0000 20-03-310-0000 20-03-310-0000 20-03-310-0000 20-03-310-00000 20-03-310-0000 20-03-310-0000 20-03-310-0000 20-03-310-0000 20-03-310-0000 20-03-310-0000 20-03-310-0000 20-03-310-0000 20-03-310-0000 20-03-310-0000 20-03-310-0000 20-03-310-0000 20-03-310-0000 20-03-310-0000 20-03-310-0000 20-03-310-0000 20-03-310-00000 20-03-310-0000 20-03-310-0000 20-03-310-0000 20-03-310-0000 20 | 3923 S DR MARTIN LUTHER KING JR DR 5340 S LOWE AVE 430 E 48TH PL 148 W SWANN ST 3706 S WABASH AVE 5337 S INDIANA AVE 4738 S ST LAWRENCE AVE 4451 S VINCENNES AVE 5451 S VINCENNES AVE 5464 S WENTWORTH AVE 5246 S CALUMET AVE 5246 S CALUMET AVE 5246 S CALUMET AVE 5245 C CALUMET AVE 5241 S SHIELDS AVE 4510 S VINCENNES AVE 4511 S SINELDS AVE 4512 S CALUMET AVE 4323 S CALUMET AVE 4324 S CALUMET AVE 4397 S CALUMET AVE 4497 S CALUMET AVE 4497 S CALUMET AVE 4498 S CALUMET AVE 4510 S CALUMET AVE 4510 S CALUMET AVE 4510 S PRINCETON AVE 4510 S CALUMET AVE 4511 S CALUMET AVE 4512 S SHELDS AVE 5500 S LA SALLE ST 5426 S SHELDS AVE 5501 S CALUMET AVE 4512 S CHAMPLAIN AVE 4513 S CHAMPLAIN AVE 4513 S CHAMPLAIN AVE 4514 S CALUMET AVE 4518 S CALUMET AVE 4518 S CALUMET AVE 4518 S CALUMET AVE 4524 S S LA SALLE ST 5659 S LA SALLE ST 5659 S LA SALLE ST 5654 S LA SALLE ST 5524 S CALUMET AVE 5525 S PRINCETON AVE 5405 S PRINCETON AVE | Owned by City | RM-5 RS-3 RM-5 RS-3 RM-5 RM-5 RM-5 RM-5 RM-5 RM-5 RM-5 RM-5 | 3 GRAND BOULEVARD 3 NEW CITY 3 GRAND BOULEVARD 3 FULLER PARK 3 DOUGLAS 3 WASHINGTON PARK 3 GRAND BOULEVARD 3 GRAND BOULEVARD 3 GRAND BOULEVARD 3 ENGLEWOOD 3 WASHINGTON PARK 3 GRAND BOULEVARD 4 GRAND BOULEVARD 5 GRAND BOULEVARD 6 GRAND BOULEVARD 7 ENGLEWOOD 7 FULLER PARK 7 FULLER PARK 7 GRAND BOULEVARD 7 GRAND BOULEVA | Partially Verified - Partially | |

| 20-03-418-022-0000 20-03-418-023-0000 | | | | | | |
|---------------------------------------------------------------------------------------------------------------------------------------------------------------------------------------------------------------------------------------------------------------------------------------------------------------------------------------------------------------------------------------------------------------------------------------------------------------------------------------------------------------------------------------------------------------------------------------------------------------------------------------------------------------------------------------------------------------------------------------------------------------------------------------------------------------------------------------------------------------------------------------------------------------------------------------------------------------------------------------------------------------------------------|------------------------------------------------------------------------------------------------------------------------------------------------------------------------------------------------------------------------------------------------------------------------------------------------------------------------------------------------------------------------------------------------------------------------------------------------------------------------------------------------------------------------------------------------------------------------------------------------------------------------------------------------------------------------------------------------------------------------------------------------------------------------------------------------------------------------------------------------------------------------------------------------------------------------------------------------------------------------------------------|---------------------------------------------------------------------------------------------------------------------------------------------------------------------------------------------------------------------------------------------------------------------------------------------------------------------------------------------------------------------------------------------------------------------------------------------------------------------------------------------------------------------------------------------------------------------------------------------------------------------------------------------------------------------------------------------------------------------------------------------------------------------------------------------------------------------------------------------------------------------------------------------------------------------------------------------------------------------------------------------------------------------------------------------------------------------------------------------------------------------------------------------------------------------------------------------|------------------------------------------------------------------------------------------------------------------------------|-------------------------------------------------------------------------------------------------------------------------------------------------------------------------------------------------------------------------------------------------------------------------------------------------------------------------------------------------------------------------------------------------------------------------------------------------------------------------------------------------------------------------------------------------------------------------------------------------------------------------------------------------------------------------------------------------------------------------------------------------------------------------------------------------------------------------------------------------------------------------------------------------------------------------------------------------------------------------------------------------------------------------------------------------------------------------------------------------------------------------------------------------------------------------------------------------------------------------------------------------------------------------------------------------------------------------------------------------------------------------------------------------------------------------------------------------------------------------------------------------------------------------------------------------------------------------------------------------------------------------------------------------------------------------------------------------------------------------------------------------------------------------------------------------------------------------------------------------------------------------------------------------------------------------------------------------------------------------------------------------------------------------------------------------------------------------------------------------------------------------------|----------------------------------------------------------------------------------------------------------------------------------------------------------------------------------------------------------------------------------------------------------------------------------------------------------------------------------------------------------------------------------------------------------------------------------------------------------------------------------------------------------------------------------------------------------------------------------------------------------------------------------------------------------------------------------------------------------------------------------------------------------------------------------------------------------------------------------------------------------------------------------------------------------------------------------------------------------------------------------------------------------------------------------------------------------------------------------------------------------------------------------------------------------------------------------------------------------------------------------------------------------------------------------------------------------------------------------------------------------------------------------------------------------------------------------------------------------------------------------------------------------------------------------------------------------------------------------------------------------------------------------------|-----------------------|
| | 4533 S ST LAWRENCE AVE | Owned by City - | RT-4 | 3 GRAND BOULEVARD | Partially Verified - | _ |
| | 4535 S ST LAWRENCE AVE | Owned by City - | RT-4 | 3 GRAND BOULEVARD | Partially Verified - | _ |
| 20-03-407-014-0000 | 440 E 45TH ST | Owned by City - | RM-5 | 3 GRAND BOULEVARD | Partially Verified - | _ |
| 20-09-310-016-0000 | 5237 S UNION AVE | Owned by City - | RS-3 | 3 NEW CITY | Unverified - | _ |
| 20-09-303-019-0000 | 5137 S LOWE AVE | Owned by City - | RS-3 | 3 NEW CITY | Partially Verified - | _ |
| 20-10-200-017-0000 | 432 E 48TH ST | Owned by City - | RM-5 | 3 GRAND BOULEVARD | Partially Verified - | _ |
| 20-15-103-014-0000 | 225 E GARFIELD BLVD | Owned by City - | B1-2 | 3 WASHINGTON PARK | Unverified - | _ |
| 20-03-116-011-0000 | 4100 S CALUMET AVE | Owned by City - | RM-5 | 3 GRAND BOULEVARD | Partially Verified - | _ |
| 20-10-306-027-0000 | 5227 S CALUMET AVE | Owned by City - | RM-5 | 3 WASHINGTON PARK | Partially Verified - | _ |
| 20-16-204-020-0000 | 5625 S WENTWORTH AVE | Owned by City - | B3-1 | 3 ENGLEWOOD | Unverified - | |
| 20-09-414-030-0000 | 5400 S SHIELDS AVE | Owned by City - | RS-3 | 3 FULLER PARK | Unverified - | |
| 20-03-304-044-0000 | 4314 S CALUMET AVE | Owned by City - | RM-5 | 3 GRAND BOULEVARD | Partially Verified - | _ |
| 20-09-202-018-0000 | 4729 S PRINCETON AVE | Owned by City - | RS-3 | 3 FULLER PARK | Unverified - | _ |
| 20-16-206-077-0000 | 5634 S LAFAYETTE AVE | Owned by City - | RS-3 | 3 WASHINGTON PARK | Partially Verified - | _ |
| 20-10-122-013-0000 | 5020 S CALUMET AVE | Owned by City - | RM-5 | 3 GRAND BOULEVARD | Partially Verified - | |
| 20-10-314-016-0000 | 5412 S PRAIRIE AVE | Owned by City - | RM-5 | 3 WASHINGTON PARK | Partially Verified - | |
| 20-09-318-027-0000 | 5306 S LOWE AVE | Owned by City - | RS-3 | 3 NEW CITY | Unverified - | |
| 17-34-318-010-0000 | 3725 S GILES AVE | Owned by City - | RM-5 | 3 DOUGLAS | Partially Verified - | |
| 17-34-309-051-0000 | 3665 S INDIANA AVE | Owned by City - | RM-5 | 3 DOUGLAS | Partially Verified - | _ |
| 20-10-310-003-0000 | 5317 S MICHIGAN AVE | Owned by City - | RM-5 | 3 WASHINGTON PARK | Partially Verified - | _ |
| 20-09-201-072-0000 | 322 W 48TH PL | Owned by City - | RS-3 | 3 FULLER PARK | Partially Verified - | _ |
| 20-15-312-041-0000 | 3117 S STATE ST | Owned by City - | PD 1 | 3 DOUGLAS | Partially Verified - | _ |
| 20-10-302-009-0000 | 5147 S MICHIGAN AVE | Owned by City - | RM-5 | 3 WASHINGTON PARK | Partially Verified - | _ |
| 20-16-204-060-0000 | 5646 S LA SALLE ST | Owned by City - | B3-1 | 3 ENGLEWOOD | Unverified - | - |
| 17-34-321-018-0000 | 21 E 38TH ST | Owned by City - | C1-3 | 3 DOUGLAS | Unverified - | _ |
| 20-10-122-015-0000 | 5034 S CALUMET AVE | Owned by City - | RM-5 | 3 GRAND BOULEVARD | Partially Verified - | _ |
| 17-34-310-075-0000 | 3562 S GILES AVE | Owned by City - | RM-5 | 3 DOUGLAS | Partially Verified - | _ |
| 17-34-321-006-0000 | 3823 S STATE ST | Owned by City - | C1-3 | 3 DOUGLAS | Partially Verified - | _ |
| 20-10-305-024-0000 | 5161 S PRAIRIE AVE | Owned by City - | RM-5 | 3 WASHINGTON PARK | Partially Verified - | _ |
| 20-09-302-013-0000 | 5133 S UNION AVE | Owned by City - | RS-3 | 3 NEW CITY | Partially Verified - | _ |
| 20-10-304-050-0000 | 5252 S PRAIRIE AVE | Owned by City - | RM-5 | 3 WASHINGTON PARK | Partially Verified - | _ |
| 20-10-312-017-0000 | 306 E 54TH ST | Owned by City - | RM-5 | 3 WASHINGTON PARK | Partially Verified - | _ |
| 20-09-417-068-0000 | 5428 S WELLS ST | Owned by City - | RS-3 | 3 FULLER PARK | Partially Verified - | _ |
| 20-09-416-032-0000 | 5335 S SHIELDS AVE | Owned by City - | RS-3 | 3 FULLER PARK | Partially Verified - | _ |
| 17-34-323-014-0000 | 3805 S MICHIGAN AVE | Owned by City - | C1-3 | 3 DOUGLAS | Partially Verified - | _ |
| 20-10-305-041-0000 | 5230 S CALUMET AVE | Owned by City - | RM-5 | 3 WASHINGTON PARK | Partially Verified - | _ |
| 17-34-321-007-0000 | 3825 S STATE ST | Owned by City - | C1-3 | 3 DOUGLAS | Partially Verified - | - |
| 17-34-313-003-0000 | 3709 S STATE ST | Owned by City - | C1-3 | 3 DOUGLAS | Unverified - | _ |
| 20-03-108-015-0000 | 4006 S INDIANA AVE | Owned by City - | RM-5 | 3 GRAND BOULEVARD | Partially Verified - | _ |
| 20-09-401-023-0000 | 5158 S PRINCETON AVE | Owned by City - | RS-3 | 3 FULLER PARK | Unverified - | _ |
| 20-09-402-010-0000 | 5149 S PRINCETON AVE | Owned by City - | RS-3 | 3 FULLER PARK | Unverified - | - |
| 17-34-318-013-0000 | 3731 S GILES AVE | Owned by City - | RM-5 | 3 DOUGLAS | Partially Verified - | - |
| 20-10-123-013-0000 | 5035 S CALUMET AVE | Owned by City - | RM-5 | 3 GRAND BOULEVARD | Partially Verified - | - |
| 17-34-306-025-0000 | 35 E 36TH PL | Owned by City - | RM-5 | 3 DOUGLAS | Unverified - | - |
| 20-09-310-011-0000 | 5227 S UNION AVE | Owned by City - | RS-3 | 3 NEW CITY | Unverified - | - |
| 20-09-201-018-0000 | 4731 S SHIELDS AVE | Owned by City - | RS-3 | 3 FULLER PARK | Partially Verified - | - |
| 20-04-446-011-0000 | 150 W SWANN ST | Owned by City - | RS-3 | 3 FULLER PARK | Partially Verified - | - |
| 20-10-116-014-0000 | 4953 S PRAIRIE AVE | Owned by City - | RM-5 | 3 GRAND BOULEVARD | Partially Verified - | - |
| 20-16-206-013-0000 | 5521 S PERRY AVE | Owned by City - | RS-3 | 3 WASHINGTON PARK | Partially Verified - | - |
| 20-09-302-030-0000 | 5114 S LOWE AVE | Owned by City - | RS-3 | 3 NEW CITY | Unverified - | - |
| 17-34-306-036-0000 | 3662 S WABASH AVE | Owned by City - | RM-5 | 3 DOUGLAS | Unverified - | - |
| 20-09-318-004-0000 | 5307 S UNION AVE | Owned by City - | RS-3 | 3 NEW CITY | Unverified - | - |
| 20-09-303-015-0000 | 5129 S LOWE AVE | Owned by City - | RS-3 | 3 NEW CITY | Partially Verified - | - |
| 20-03-107-016-0000 | 4032 S MICHIGAN AVE | Owned by City - | B3-2 | 3 GRAND BOULEVARD | Partially Verified - | - |
| 20-03-220-023-0000 | 426 E 42ND PL | Owned by City - | RM-5 | 3 GRAND BOULEVARD | Partially Verified - | - |
| 20-10-306-009-0000 | 5137 S CALUMET AVE | Owned by City - | RM-5 | 3 WASHINGTON PARK | Partially Verified - | - |
| 20-10-200-016-0000 | 430 E 48TH ST | Owned by City - | RM-5 | 3 GRAND BOULEVARD | Partially Verified - | - |
| 20-09-414-046-0000 | 5434 S SHIELDS AVE | Owned by City - | RS-3 | 3 FULLER PARK | Partially Verified - | - |
| 20-16-205-002-0000 | 5527 S LA SALLE ST | Owned by City - | RS-3 | 3 ENGLEWOOD | Unverified - | - |
| 17-34-318-009-0000 | 3723 S GILES AVE | Owned by City - | RM-5 | 3 DOUGLAS | Partially Verified - | - |
| | 4343 S PRAIRIE AVE | Owned by City - | RM-5 | 3 GRAND BOULEVARD | Partially Verified - | - |
| 20-03-304-019-0000 | 1051 0 0011055011 1115 | | | | | |
| 20-09-212-031-0000 | 4951 S PRINCETON AVE | Owned by City - | RS-3 | 3 FULLER PARK | Unverified - | - |
| 20-09-212-031-0000 17-34-318-012-0000 | 3729 S GILES AVE | Owned by City - | RM-5 | 3 DOUGLAS | Partially Verified - | - |
| 20-09-212-031-0000 17-34-318-012-0000 20-03-422-022-0000 | 3729 S GILES AVE 4640 S VINCENNES AVE | Owned by City - Owned by City - | RM-5 RM-5 | 3 DOUGLAS 3 GRAND BOULEVARD | Partially Verified - Partially Verified - | - - - |
| 20-09-212-031-0000 17-34-318-012-0000 20-03-422-022-0000 17-34-322-042-0000 | 3729 S GILES AVE 4640 S VINCENNES AVE 3840 S MICHIGAN AVE | Owned by City - Owned by City - Owned by City - | RM-5 RM-5 C1-3 | 3 DOUGLAS 3 GRAND BOULEVARD 3 DOUGLAS | Partially Verified - Partially Verified - Unverified - | - - - |
| 20-09-212-031-0000 17-34-318-012-0000 20-03-422-022-0000 17-34-322-042-0000 20-16-200-036-0000 | 3729 S GILES AVE 4640 S VINCENNES AVE 3840 S MICHIGAN AVE 5560 S SHIELDS AVE | Owned by City - Owned by City - Owned by City - Owned by City - | RM-5 RM-5 C1-3 RS-3 | 3 DOUGLAS 3 GRAND BOULEVARD 3 DOUGLAS 3 ENGLEWOOD | Partially Verified - Partially Verified - Unverified - Partially Verified - | - - - - |
| 20-09-212-031-0000 17-34-318-012-0000 20-03-422-022-0000 17-34-322-042-0000 20-16-200-036-0000 20-10-306-008-0000 | 3729 S GILES AVE 4640 S VINCENNES AVE 3840 S MICHIGAN AVE 5560 S SHIELDS AVE 5135 S CALUMET AVE | Owned by City - | RM-5 RM-5 C1-3 RS-3 RM-5 | 3 DOUGLAS 3 GRAND BOULEVARD 3 DOUGLAS 3 ENGLEWOOD 3 WASHINGTON PARK | Partially Verified - Partially Verified - Unverified - Partially Verified - Partially Verified - | - - - - - |
| 20-09-212-031-0000 17-34-318-012-0000 20-03-422-002-0000 17-34-322-042-0000 20-16-200-036-0000 20-10-306-0080-0000 20-09-201-023-0000 | 3729 S GILES AVE 4640 S VINCENNES AVE 3840 S MICHIGAN AVE 5560 S SHIELDS AVE 5135 S CALUMET AVE 4742 S PRINCETON AVE | Owned by City - | RM-5 RM-5 C1-3 RS-3 RM-5 RS-3 | 3 DOUGLAS 3 GRAND BOULEVARD 3 DOUGLAS 3 ENGLEWOOD 3 WASHINGTON PARK 3 FULLER PARK | Partially Verified - Partially Verified - Unverified - Partially Verified - Partially Verified - Partially Verified - | - - - - - |
| 20-09-212-031-0000 17-34-318-012-0000 20-03-422-022-0000 17-34-322-042-0000 20-16-200-036-0000 20-10-306-008-0000 20-09-201-023-0000 20-03-305-003-0000 | 3729 S GILES AVE 4640 S VINCENNES AVE 3840 S MICHIGAN AVE 5560 S SHIELDS AVE 5135 S CALUMET AVE 4742 S PRINCETON AVE 4317 S CALUMET AVE | Owned by City - | RM-5 RM-5 C1-3 RS-3 RM-5 RS-3 RM-5 | 3 DOUGLAS 3 GRAND BOULEVARD 3 DOUGLAS 3 ENGLEWOOD 3 WASHINGTON PARK 3 FULLER PARK 3 GRAND BOULEVARD | Partially Verified - Partially Verified - Unverified - Partially Verified - Partially Verified - Partially Verified - Partially Verified - | - |
| 20-09-212-031-0000 17-34-318-012-0000 20-03-422-022-0000 17-34-322-042-0000 20-16-200-036-0000 20-10-306-008-0000 20-09-201-023-0000 20-03-305-003-0000 20-03-102-016-0000 | 3729 S GILES AVE 4640 S VINCENNES AVE 3840 S MICHIGAN AVE 5560 S SHIELDS AVE 5135 S CALUMET AVE 4742 S PRINCETON AVE 4317 S CALUMET AVE 3928 S INDIANA AVE | Owned by City - | RM-5 RM-5 C1-3 RS-3 RM-5 RS-3 RM-5 RM-5 | 3 DOUGLAS 3 GRAND BOULEVARD 3 DOUGLAS 3 ENGLEWOOD 3 WASHINGTON PARK 3 FULLER PARK 3 GRAND BOULEVARD 3 GRAND BOULEVARD | Partially Verified - Partially Verified - Unverified - Partially Verified - | - |
| 20-09-212-031-0000 17-34-318-012-0000 20-03-422-022-0000 17-34-322-042-0000 20-16-200-036-0000 20-10-306-008-0000 20-09-201-023-0000 20-03-305-003-0000 20-03-102-016-0000 20-09-401-004-0000 | 3729 S GILES AVE 4640 S VINCENNES AVE 3840 S MICHIGAN AVE 5560 S SHIELDS AVE 5135 S CALUMET AVE 4742 S PRINCETON AVE 4317 S CALUMET AVE 3128 S INDIANA AVE 319 W 515T PL | Owned by City | RM-5 RM-5 C1-3 RS-3 RM-5 RS-3 RM-5 RM-5 | 3 DOUGLAS 3 GRAND BOULEVARD 3 DOUGLAS 3 ENGLEWOOD 3 WASHINGTON PARK 3 FULLER PARK 3 GRAND BOULEVARD 3 GRAND BOULEVARD 3 FULLER PARK | Partially Verified - Partially Verified - Unverified - Partially Verified - | - |
| 20-09-212-031-0000 17-34-318-012-0000 20-03-422-022-0000 17-34-322-042-0000 20-16-200-036-0000 20-10-306-008-0000 20-03-305-003-0000 20-03-305-003-0000 20-03-102-016-0000 20-09-401-004-0000 20-09-401-004-0000 20-09-212-032-0000 | 3729 S GILES AVE 4640 S VINCENNES AVE 3840 S MICHIGAN AVE 5560 S SHIELDS AVE 5135 S CALUMET AVE 4742 S PRINCETON AVE 4317 S CALUMET AVE 3928 S INDIANA AVE 319 W 51ST PL 4953 S PRINCETON AVE | Owned by City - | RM-5 RM-5 C1-3 RS-3 RM-5 RS-3 RM-5 RM-5 RS-3 RS-3 | 3 DOUGLAS 3 GRAND BOULEVARD 3 DOUGLAS 3 ENGLEWOOD 3 WASHINGTON PARK 3 FULLER PARK 3 GRAND BOULEVARD 3 GRAND BOULEVARD 3 FULLER PARK 3 FULLER PARK | Partially Verified - Partially Verified - Unverified - Partially Verified - Unverified - Unverified - | - |
| 20-09-212-031-0000 17-34-318-012-0000 20-03-422-022-0000 17-34-322-042-0000 20-16-200-036-0000 20-09-201-023-0000 20-09-201-023-0000 20-03-102-016-0000 20-09-401-004-0000 20-09-212-032-0000 20-09-211-049-0000 | 3729 S GILES AVE 4640 S VINCENNES AVE 3840 S MICHIGAN AVE 5560 S SHIELDS AVE 5135 S CALUMET AVE 4742 S PRINCETON AVE 4317 S CALUMET AVE 3928 S INDIANA AVE 319 W 515T PL 4953 S PRINCETON AVE 4950 S PRINCETON AVE | Owned by City | RM-5 RM-5 C1-3 RS-3 RM-5 RS-3 RM-5 RM-5 RS-3 RS-3 | 3 DOUGLAS 3 GRAND BOULEVARD 3 DOUGLAS 3 ENGLEWOOD 3 WASHINGTON PARK 3 FULLER PARK 3 GRAND BOULEVARD 3 GRAND BOULEVARD 3 FULLER PARK 3 FULLER PARK 3 FULLER PARK | Partially Verified - Partially Verified - Unverified - Partially Verified - Unverified - Unverified - Unverified - | - |
| 20-09-212-031-0000 17-34-318-012-0000 20-03-422-022-0000 17-34-322-042-0000 20-16-200-036-0000 20-09-201-023-0000 20-03-305-003-0000 20-03-102-016-0000 20-09-212-032-0000 20-09-212-032-0000 20-09-212-032-0000 20-09-211-049-0000 20-10-301-046-0000 | 3729 S GILES AVE 4640 S VINCENNES AVE 3840 S MICHIGAN AVE 5560 S SHIELDS AVE 5135 S CALUMET AVE 4742 S PRINCETON AVE 4317 S CALUMET AVE 3928 S INDIANA AVE 319 W 515T PL 4953 S PRINCETON AVE 4950 S PRINCETON AVE 5158 S MICHIGAN AVE | Owned by City | RM-5 RM-5 C1-3 RS-3 RM-5 RS-3 RM-5 RM-5 RS-3 RS-3 RS-3 RS-3 | 3 DOUGLAS 3 GRAND BOULEVARD 3 DOUGLAS 3 ENGLEWOOD 3 WASHINGTON PARK 3 FULLER PARK 3 GRAND BOULEVARD 3 GRAND BOULEVARD 3 FULLER PARK 3 WASHINGTON PARK | Partially Verified - Partially Verified - Unverified - Partially Verified - Unverified - Unverified - Unverified - Unverified - Partially Verified - Partially Verified - Unverified - Partially Verified - | - |
| 20-09-212-031-0000 17-34-318-012-0000 20-03-422-022-0000 17-34-322-042-0000 20-16-200-036-0000 20-13-06-008-0000 20-03-305-003-0000 20-03-102-016-0000 20-03-102-016-0000 20-09-211-049-0000 20-09-211-049-0000 20-09-316-016-0000 20-03-316-016-0000 | 3729 S GILES AVE 4640 S VINCENNES AVE 4640 S VINCENNES AVE 4840 S MICHIGAN AVE 5560 S SHIELDS AVE 5135 S CALUMET AVE 4742 S PRINCETON AVE 4317 S CALUMET AVE 4328 S INDIANA AVE 319 W 5137 P L 4953 S PRINCETON AVE 4950 S PRINCETON AVE 4950 S PRINCETON AVE 45518 S MICHIGAN AVE 4502 S CALUMET AVE | Owned by City | RM-5 RM-5 C1-3 RS-3 RM-5 RS-3 RM-5 RM-5 RS-3 RS-3 RS-3 RM-5 RM-5 | 3 DOUGLAS 3 GRAND BOULEVARD 3 DOUGLAS 3 ENGLEWOOD 3 WASHINGTON PARK 3 FULLER PARK 3 GRAND BOULEVARD 3 GRAND BOULEVARD 3 FULLER PARK 3 FULLER PARK 3 FULLER PARK 3 WASHINGTON PARK 3 GRAND BOULEVARD | Partially Verified - Partially Verified - Unverified - Partially Verified - Unverified - Unverified - Unverified - Unverified - Partially Verified - | - |
| 20-09-212-031-0000 17-34-318-012-0000 17-34-318-012-0000 17-34-322-042-0000 20-16-200-036-0000 20-09-201-023-0000 20-09-201-023-0000 20-09-401-004-0000 20-09-212-032-0000 20-09-211-049-0000 20-10-301-046-0000 20-10-301-046-0000 20-09-316-016-0000 17-34-318-014-0000 | 3729 S GILES AVE 4640 S VINCENNES AVE 3840 S MICHIGAN AVE 5560 S SHIELDS AVE 5135 S CALUMET AVE 4742 S PRINCETON AVE 4317 S CALUMET AVE 3928 S INDIANA AVE 319 W 51ST PL 4953 S PRINCETON AVE 4950 S PRINCETON AVE 5158 S MICHIGAN AVE 4502 S CALUMET AVE 3733 S GILES AVE | Owned by City | RM-5 RM-5 C1-3 RS-3 RM-5 RM-5 RM-5 RM-5 RS-3 RS-3 RM-5 RM-5 RM-5 | 3 DOUGLAS 3 GRAND BOULEVARD 3 DOUGLAS 3 ENGLEWOOD 3 WASHINGTON PARK 3 FULLER PARK 3 GRAND BOULEVARD 3 GRAND BOULEVARD 3 FULLER PARK 3 FULLER PARK 3 FULLER PARK 3 WASHINGTON PARK 3 GRAND BOULEVARD 3 GRAND BOULEVARD | Partially Verified - Partially Verified - Unverified - Partially Verified - Unverified - Unverified - Partially Verified - | - |
| 20-09-212-031-0000 17-34-318-012-0000 20-03-422-022-0000 17-34-322-042-0000 20-16-200-036-0000 20-09-201-023-0000 20-03-305-003-0000 20-09-210-030-0000 20-09-212-032-0000 20-09-212-032-0000 20-09-316-010-0000 20-09-316-010-0000 20-09-316-016-0000 20-09-316-016-0000 20-03-316-016-0000 20-03-316-016-0000 20-03-109-03-0000 | 3729 S GILES AVE 4640 S VINCENNES AVE 3840 S MICHIGAN AVE 5560 S SHIELDS AVE 5135 S CALUMET AVE 4742 S PRINCETON AVE 4317 S CALUMET AVE 3928 S INDIANA AVE 319 W 515T PL 4953 S PRINCETON AVE 4950 S PRINCETON AVE 4502 S CALUMET AVE 4502 S CALUMET AVE 4502 S CALUMET AVE 4503 S GILES AVE 4015 S INDIANA AVE | Owned by City | RM-5 RM-5 C1-3 RS-3 RM-5 RS-3 RM-5 RS-3 RS-3 RM-5 RM-5 RM-5 RM-5 RM-5 | 3 DOUGLAS 3 GRAND BOULEVARD 3 DOUGLAS 3 ENGLEWOOD 3 WASHINGTON PARK 3 FULLER PARK 3 GRAND BOULEVARD 3 GRAND BOULEVARD 3 FULLER PARK 3 FULLER PARK 4 FULLER PARK 5 FULLER PARK 5 GRAND BOULEVARD 6 GRAND BOULEVARD 7 DOUGLAS | Partially Verified - Partially Verified - Unverified - Partially Verified - Unverified - Unverified - Unverified - Partially Verified - Unverified - Unverified - | - |
| 20-09-212-031-0000 17-34-318-012-0000 20-03-422-022-0000 17-34-322-042-0000 20-16-200-036-0000 20-03-0000 20-03-05-003-0000 20-03-102-016-0000 20-03-102-016-0000 20-09-211-049-0000 20-09-211-049-0000 20-09-316-010-0000 20-03-316-016-0000 17-34-318-014-0000 20-03-109-003-0000 20-03-109-003-0000 | 3729 S GILES AVE 4640 S VINCENNES AVE 4640 S VINCENNES AVE 4640 S VINCENNES AVE 5560 S SHIELDS AVE 5185 S CALUMET AVE 4742 S PRINCETON AVE 4317 S CALUMET AVE 43217 S CALUMET AVE 4328 S INDIANA AVE 319 W 5157 PL 4953 S PRINCETON AVE 4950 S PRINCETON AVE 5158 S MICHIGAN AVE 4502 S CALUMET AVE 3733 S GILES AVE 4015 S INDIANA AVE 5341 S PRAIRIE AVE | Owned by City | RM-5 RM-5 C1-3 RS-3 RM-5 RM-5 RM-5 RS-3 RS-3 RS-3 RM-5 RM-5 RM-5 RM-5 | 3 DOUGLAS 3 GRAND BOULEVARD 3 DOUGLAS 3 ENGLEWOOD 3 WASHINGTON PARK 3 FULLER PARK 3 GRAND BOULEVARD 3 GRAND BOULEVARD 3 FULLER PARK 3 FULLER PARK 3 FULLER PARK 3 FULLER PARK 3 GRAND BOULEVARD 3 WASHINGTON PARK 3 GRAND BOULEVARD 3 DOUGLAS 3 GRAND BOULEVARD 3 WASHINGTON PARK | Partially Verified - Partially Verified - Unverified - Partially Verified - Unverified - Unverified - Partially Verified - | - |
| 20-09-212-031-0000 17-34-318-012-0000 20-03-422-022-0000 17-34-322-042-0000 20-16-200-036-0000 20-09-201-023-0000 20-09-201-023-0000 20-09-401-004-0000 20-09-212-032-0000 20-09-211-049-0000 20-10-301-046-0000 20-10-301-046-0000 20-10-318-014-0000 20-10-312-013-0000 20-10-312-013-0000 20-10-312-013-0000 20-10-312-013-0000 20-03-109-003-0000 20-03-109-003-0000 20-03-09-0000 | 3729 S GILES AVE 4640 S VINCENNES AVE 3840 S MICHIGAN AVE 5560 S SHIELDS AVE 5135 S CALUMET AVE 4742 S PRINCETON AVE 4317 S CALUMET AVE 3928 S INDIANA AVE 319 W 51ST PL 4953 S PRINCETON AVE 4950 S PRINCETON AVE 4950 S PRINCETON AVE 5158 S MICHIGAN AVE 4502 S CALUMET AVE 3733 S GILES AVE 4015 S INDIANA AVE 5311 S PRAIRIE AVE 4314 S VERNON AVE | Owned by City | RM-5 RM-5 C1-3 RS-3 RM-5 RM-5 RM-5 RS-3 RS-3 RM-5 RM-5 RM-5 RM-5 RM-5 RM-5 | 3 DOUGLAS 3 GRAND BOULEVARD 3 DOUGLAS 3 ENGLEWOOD 3 WASHINGTON PARK 3 FULLER PARK 3 GRAND BOULEVARD 3 FAND BOULEVARD 3 FULLER PARK 3 FULLER PARK 3 FULLER PARK 3 WASHINGTON PARK 3 GRAND BOULEVARD 3 DOUGLAS 3 GRAND BOULEVARD 3 DOUGLAS 3 WASHINGTON PARK 3 GRAND BOULEVARD 3 WASHINGTON PARK 3 WASHINGTON PARK 3 GRAND BOULEVARD 3 WASHINGTON PARK 3 GRAND BOULEVARD | Partially Verified - Unverified - Unverified - Partially Verified - | |
| 20-09-212-031-0000 17-34-318-012-0000 20-03-422-022-0000 17-34-322-042-0000 20-16-200-036-0000 20-09-201-023-0000 20-03-305-003-0000 20-09-201-03-0000 20-09-212-032-0000 20-09-212-032-0000 20-09-213-031-046-0000 20-03-136-016-0000 20-03-136-016-0000 20-03-109-03-0000 20-10-312-013-0000 20-10-312-013-0000 20-10-312-013-0000 20-10-312-013-0000 20-10-207-023-0000 | 3729 S GILES AVE 4640 S VINCENNES AVE 3840 S MICHIGAN AVE 5560 S SHIELDS AVE 5135 S CALUMET AVE 4742 S PRINCETON AVE 4317 S CALUMET AVE 3928 S INDIANA AVE 319 W 515T PL 4953 S PRINCETON AVE 4950 S PRINCETON AVE 5158 S MICHIGAN AVE 5158 S MICHIGAN AVE 5450 S CALUMET AVE 4502 S CALUMET AVE 4502 S CALUMET AVE 4503 S GILES AVE 4015 S INDIANA AVE 5341 S PRAIRIE AVE 4314 S VERNON AVE 5609 S LAFAYETTE AVE | Owned by City | RM-5 RM-5 C1-3 RS-3 RM-5 RS-3 RM-5 RS-3 RS-3 RM-5 RM-5 RM-5 RM-5 RM-5 RM-5 RM-5 | 3 DOUGLAS 3 GRAND BOULEVARD 3 DOUGLAS 3 ENGLEWOOD 3 WASHINGTON PARK 3 FULLER PARK 3 GRAND BOULEVARD 3 GRAND BOULEVARD 3 FULLER PARK 4 FULLER PARK 5 FULLER PARK 5 FULLER PARK 6 WASHINGTON PARK 7 GRAND BOULEVARD 7 DOUGLAS 8 GRAND BOULEVARD 7 GRAND BOULEVARD 8 GRAND BOULEVARD 9 GRAND BOULEVARD 9 GRAND BOULEVARD 9 WASHINGTON PARK 1 GRAND BOULEVARD 9 WASHINGTON PARK 1 GRAND BOULEVARD 1 WASHINGTON PARK | Partially Verified - Partially Verified - Unverified - Partially Verified - Unverified - Unverified - Partially Verified - | - |
| 20-09-212-031-0000 17-34-318-012-0000 17-34-318-012-0000 20-03-422-022-0000 17-34-322-042-0000 20-16-200-036-0000 20-09-201-023-0000 20-03-102-016-0000 20-09-401-004-0000 20-09-211-032-0000 20-09-211-049-0000 20-103-105-016-0000 17-34-318-014-0000 17-34-318-014-0000 20-03-3109-003-0000 20-03-3109-003-0000 20-03-400-021-0000 20-03-400-021-0000 20-03-400-021-0000 20-03-400-021-0000 20-03-400-021-0000 20-03-400-021-0000 20-03-400-021-0000 | 3729 S GILES AVE 4640 S VINCENNES AVE 4640 S VINCENNES AVE 4640 S VINCENNES AVE 5560 S SHIELDS AVE 5135 S CALUMET AVE 4742 S PRINCETON AVE 4317 S CALUMET AVE 4317 S CALUMET AVE 4318 S INDIANA AVE 319 W 5157 PL 4953 S PRINCETON AVE 4950 S PRINCETON AVE 4950 S PRINCETON AVE 5158 S MICHIGAN AVE 4502 S CALUMET AVE 3733 S GILES AVE 4015 S INDIANA AVE 5341 S PRAIRIE AVE 4314 S VERNON AVE 5609 S LAFAYETTE AVE 631 E 45TH ST | Owned by City | RM-5 RM-5 RM-5 RS-3 RS-3 RM-5 RM-5 RM-5 RS-3 RS-3 RM-5 RM-5 RM-5 RM-5 RM-5 RM-5 RM-5 RM-5 | 3 DOUGLAS 3 GRAND BOULEVARD 3 DOUGLAS 3 ENGLEWOOD 3 WASHINGTON PARK 3 FULLER PARK 3 GRAND BOULEVARD 3 GRAND BOULEVARD 3 FULLER PARK 3 FULLER PARK 3 FULLER PARK 3 FULLER PARK 3 GRAND BOULEVARD 3 DOUGLAS 5 GRAND BOULEVARD 3 WASHINGTON PARK 3 GRAND BOULEVARD | Partially Verified - Partially Verified - Unverified - Partially Verified - Unverified - Unverified - Partially Verified - | - |
| 20-09-212-031-0000 17-34-318-012-0000 17-34-318-012-0000 20-13-22-042-0000 20-13-20-42-0000 20-13-20-20-0000 20-09-201-023-0000 20-09-201-023-0000 20-09-212-032-0000 20-09-212-032-0000 20-09-211-049-0000 20-10-301-046-0000 20-10-311-041-0000 20-10-311-041-0000 20-10-311-041-0000 20-10-311-041-0000 20-10-311-041-0000 20-10-312-013-0000 20-10-312-013-0000 20-10-207-023-0000 20-10-301-0000 20-10-111-012-00000 20-10-111-012-00000 | 3729 S GILES AVE 4640 S VINCENNES AVE 4640 S VINCENNES AVE 4640 S SHIELDS AVE 5560 S SHIELDS AVE 5135 S CALUMET AVE 4742 S PRINCETON AVE 4317 S CALUMET AVE 319 W 51ST PL 4953 S PRINCETON AVE 4950 S PRINCETON AVE 4950 S PRINCETON AVE 4502 S CALUMET AVE 4502 S CALUMET AVE 4502 S CALUMET AVE 4502 S CALUMET AVE 4503 S SINCES AVE 4015 S INDIANA AVE 4518 S MICHIGAN AVE 4503 S S LES AVE 4015 S INDIANA AVE 5609 S LAFAVETTE AVE 631E 45TH ST 4837 S CALUMET AVE | Owned by City | RM-5 RM-5 RM-5 RS-3 RM-5 RS-3 RM-5 RS-3 RM-5 RS-3 RS-3 RM-5 RM-5 RM-5 RM-5 RM-5 RM-5 RM-5 RM-5 | 3 DOUGLAS 3 GRAND BOULEVARD 3 DOUGLAS 3 ENGLEWOOD 3 WASHINGTON PARK 3 FULLER PARK 3 GRAND BOULEVARD 3 FAND BOULEVARD 3 FULLER PARK 3 GRAND BOULEVARD 3 DOUGLAS 3 GRAND BOULEVARD 3 DOUGLAS 3 GRAND BOULEVARD 3 WASHINGTON PARK 3 GRAND BOULEVARD 3 GRAND BOULEVARD 3 GRAND BOULEVARD | Partially Verified - | - |
| 20-09-212-031-0000 17-34-318-012-0000 17-34-318-012-0000 20-03-422-022-0000 17-34-322-042-0000 20-16-200-036-0000 20-09-201-023-0000 20-03-102-016-0000 20-09-401-004-0000 20-09-211-032-0000 20-09-211-049-0000 20-103-105-016-0000 17-34-318-014-0000 17-34-318-014-0000 20-03-3109-003-0000 20-03-3109-003-0000 20-03-400-021-0000 20-03-400-021-0000 20-03-400-021-0000 20-03-400-021-0000 20-03-400-021-0000 20-03-400-021-0000 20-03-400-021-0000 | 3729 S GILES AVE 4640 S VINCENNES AVE 4640 S VINCENNES AVE 4640 S VINCENNES AVE 5560 S SHIELDS AVE 5135 S CALUMET AVE 4742 S PRINCETON AVE 4317 S CALUMET AVE 4317 S CALUMET AVE 4318 S INDIANA AVE 319 W 5157 PL 4953 S PRINCETON AVE 4950 S PRINCETON AVE 4950 S PRINCETON AVE 5158 S MICHIGAN AVE 4502 S CALUMET AVE 3733 S GILES AVE 4015 S INDIANA AVE 5341 S PRAIRIE AVE 4314 S VERNON AVE 5609 S LAFAYETTE AVE 631 E 45TH ST | Owned by City | RM-5 RM-5 RM-5 RS-3 RS-3 RM-5 RM-5 RM-5 RS-3 RS-3 RM-5 RM-5 RM-5 RM-5 RM-5 RM-5 RM-5 RM-5 | 3 DOUGLAS 3 GRAND BOULEVARD 3 DOUGLAS 3 ENGLEWOOD 3 WASHINGTON PARK 3 FULLER PARK 3 GRAND BOULEVARD 3 GRAND BOULEVARD 3 FULLER PARK 3 FULLER PARK 3 FULLER PARK 3 FULLER PARK 3 GRAND BOULEVARD 3 DOUGLAS 5 GRAND BOULEVARD 3 WASHINGTON PARK 3 GRAND BOULEVARD | Partially Verified - Partially Verified - Unverified - Partially Verified - Unverified - Unverified - Partially Verified - | - |
| 20-09-212-031-0000 17-34-318-012-0000 17-34-318-012-0000 20-13-22-022-0000 17-34-322-042-0000 20-16-200-036-0000 20-09-201-023-0000 20-09-301-003-0000 20-09-401-004-0000 20-09-211-049-0000 20-10-301-046-0000 17-34-318-014-0000 17-34-318-014-0000 20-03-316-0000 20-03-316-0000 20-03-316-0000 20-03-316-0000 20-03-316-0000 20-03-316-0000 20-03-316-0000 20-03-310-0000 20-03-310-0000 20-03-310-0000 20-03-310-0000 20-03-310-0000 20-03-310-0000 20-03-310-0000 20-03-310-0000 20-03-310-0000 20-03-310-0000 20-03-310-0000 20-03-310-0000 20-03-310-0000 20-03-310-0000 20-03-310-0000 | 3729 S GILES AVE 4640 S VINCENNES AVE 4640 S VINCENNES AVE 4640 S VINCENNES AVE 5560 S SHIELDS AVE 5135 S CALUMET AVE 4742 S PRINCETON AVE 4317 S CALUMET AVE 4317 S CALUMET AVE 4318 S PRINCETON AVE 4950 S PRINCETON AVE 4950 S PRINCETON AVE 4950 S PRINCETON AVE 4502 S CALUMET AVE 4733 S GILES AVE 4015 S INDIANA AVE 5341 S PRAIRIE AVE 4314 S VERNON AVE 5361 E 45TH ST 4837 S CALUMET AVE 4739 S PRAIRIE AVE 4413 S VABASH AVE | Owned by City | RM-5 RM-5 RM-5 RS-3 RS-3 RM-5 RS-3 RM-5 RM-5 RS-3 RS-3 RM-5 RM-5 RM-5 RM-5 RM-5 RM-5 RM-5 RM-5 | 3 DOUGLAS 3 GRAND BOULEVARD 3 DOUGLAS 3 ENGLEWOOD 3 WASHINGTON PARK 3 FULLER PARK 3 GRAND BOULEVARD 3 GRAND BOULEVARD 3 FULLER PARK 3 GRAND BOULEVARD 3 WASHINGTON PARK 3 GRAND BOULEVARD | Partially Verified - Partially Verified - Unverified - Partially Verified - Unverified - Unverified - Partially Verified - | - |
| 20-09-212-031-0000 17-34-318-012-0000 20-03-422-022-0000 17-34-322-042-0000 20-16-200-036-0000 20-19-201-023-0000 20-03-305-003-0000 20-03-102-016-0000 20-09-212-032-0000 20-09-211-049-0000 20-03-106-0000 20-03-106-0000 20-03-106-0000 20-03-109-03-0000 20-10-312-013-0000 20-10-312-013-0000 20-10-312-013-0000 20-10-312-013-0000 20-10-314-012-0000 20-10-111-029-0000 20-10-111-029-0000 20-10-111-029-0000 20-10-111-029-0000 | 3729 S GILES AVE 4640 S VINCENNES AVE 3840 S MICHIGAN AVE 5560 S SHIELDS AVE 5135 S CALUMET AVE 4742 S PRINCETON AVE 4317 S CALUMET AVE 3928 S INDIANA AVE 319 W 515T PL 4953 S PRINCETON AVE 4950 S PRINCETON AVE 4950 S PRINCETON AVE 5158 S MICHIGAN AVE 530 S CALUMET AVE 4502 S CALUMET AVE 3733 S GILES AVE 4015 S INDIANA AVE 5341 S PRAIRIE AVE 631 E 45TH ST 4837 S CALUMET AVE 4739 S PRAIRIE AVE 4739 S PRAIRIE AVE | Owned by City | RM-5 RM-5 RM-5 RM-5 RS-3 RM-5 RS-3 RM-5 RS-3 RS-3 RS-3 RS-3 RS-3 RS-3 RM-5 RM-5 RM-5 RM-5 RM-5 RM-5 RM-5 RM-5 | 3 DOUGLAS 3 GRAND BOULEVARD 3 DOUGLAS 3 ENGLEWOOD 3 WASHINGTON PARK 3 FULLER PARK 3 GRAND BOULEVARD 3 FULLER PARK 3 GRAND BOULEVARD 3 DOUGLAS 5 GRAND BOULEVARD 3 WASHINGTON PARK 4 GRAND BOULEVARD 5 WASHINGTON PARK 5 GRAND BOULEVARD 6 WASHINGTON PARK 7 GRAND BOULEVARD 7 GRAND BOULEVARD 8 GRAND BOULEVARD 9 GRAND BOULEVARD 9 GRAND BOULEVARD 1 GRAND BOULEVARD | Partially Verified - Partially Verified - Unverified - Partially Verified - Unverified - Unverified - Partially Verified - | - |
| 20-09-212-031-0000 17-34-318-012-0000 20-03-422-022-0000 17-34-322-042-0000 20-16-200-036-0000 20-09-201-023-0000 20-09-201-023-0000 20-09-401-004-0000 20-09-211-049-0000 20-09-211-049-0000 20-10-301-046-0000 20-10-301-046-0000 20-10-316-016-0000 17-34-318-014-0000 20-03-316-016-0000 20-03-316-016-0000 20-03-418-012-0000 20-03-418-012-0000 20-10-111-029-0000 20-10-110-029-0000 20-10-110-029-0000 20-10-110-029-0000 20-10-110-03-00000 20-10-110-03-00000 20-10-307-007-00000 20-10-307-007-00000 20-10-307-007-00000 20-10-307-007-00000 20-10-306-00000 20-10-306-00000 20-10-306-00000 20-10-306-000000 20-10-306-0000000000000000000000000000000 | 3729 S GILES AVE 4640 S VINCENNES AVE 3840 S MICHIGAN AVE 5560 S SHIELDS AVE 5135 S CALUMET AVE 4742 S PRINCETON AVE 4317 S CALUMET AVE 3132 S INDIANA AVE 313 W 51ST PL 4953 S PRINCETON AVE 4950 S PRINCETON AVE 4950 S PRINCETON AVE 4502 S CALUMET AVE 4503 S CALUMET AVE 4503 S CALUMET AVE 4503 S CALUMET AVE 4504 S CALUMET AVE 5341 S PRAIRIE AVE 4314 S VERNON AVE 5609 S LAFAVETTE AVE 631E 4 STH ST 4837 S CALUMET AVE 4739 S PRAIRIE AVE 4739 S PRAIRIE AVE 4739 S PRAIRIE AVE 4739 S PRAIRIE AVE | Owned by City | RM-5 RM-5 RM-5 RM-5 RS-3 RM-5 RS-3 RM-5 RS-3 RS-3 RS-3 RS-3 RM-5 RM-5 RM-5 RM-5 RM-5 RM-5 RM-5 RM-5 | 3 DOUGLAS 3 GRAND BOULEVARD 3 DOUGLAS 3 ENGLEWOOD 3 WASHINGTON PARK 3 GRAND BOULEVARD 3 GRAND BOULEVARD 3 FULLER PARK 3 WASHINGTON PARK 3 GRAND BOULEVARD 3 OUGLAS 3 GRAND BOULEVARD 3 WASHINGTON PARK 4 GRAND BOULEVARD 3 WASHINGTON PARK 5 GRAND BOULEVARD 6 GRAND BOULEVARD 7 GRAND BOULEVARD | Partially Verified - Unverified - Partially Verified - | - |
| 20-09-212-031-0000 17-34-318-012-0000 17-34-318-012-0000 20-03-422-022-0000 17-34-322-042-0000 20-16-200-036-0000 20-09-201-023-0000 20-03-305-003-0000 20-09-201-03-0000 20-09-212-032-0000 20-09-211-049-0000 20-09-211-049-0000 20-10-301-046-0000 20-03-316-016-0000 20-03-316-016-0000 20-03-109-003-0000 20-10-312-013-0000 20-10-312-013-0000 20-10-312-013-0000 20-03-418-012-0000 20-10-104-008-0000 20-03-307-007-0000 21-34-34-36-028-0000 20-03-340-012-015-0000 | 3729 S GILES AVE 4640 S VINCENNES AVE 4640 S VINCENNES AVE 4640 S VINCENNES AVE 5560 S SHIELDS AVE 5135 S CALUMET AVE 4742 S PRINCETON AVE 4317 S CALUMET AVE 3928 S INDIANA AVE 319 W 515T PL 4953 S PRINCETON AVE 4950 S PRINCETON AVE 4950 S PRINCETON AVE 4502 S CALUMET AVE 3733 S GILES AVE 4015 S INDIANA AVE 5341 S PRAIRIE AVE 4314 S VERNON AVE 5341 S PRAIRIE AVE 631 E 45TH ST 4837 S CALUMET AVE 4739 S PRAIRIE AVE 4413 S WABASH AVE 4413 S WABASH AVE 4642 S WABASH AVE 3642 S WABASH AVE | Owned by City | RM-5 RM-5 RM-5 RM-5 RS-3 RM-5 RS-3 RM-5 RS-3 RM-5 RS-3 RS-3 RM-5 RM-5 RM-5 RM-5 RM-5 RM-5 RM-5 RM-5 | 3 DOUGLAS 3 GRAND BOULEVARD 3 DOUGLAS 3 ENGLEWOOD 3 WASHINGTON PARK 3 FULLER PARK 3 GRAND BOULEVARD 3 FULLER PARK 3 GRAND BOULEVARD 3 WASHINGTON PARK 4 GRAND BOULEVARD 5 WASHINGTON PARK 6 GRAND BOULEVARD 7 WASHINGTON PARK 7 GRAND BOULEVARD 8 GRAND BOULEVARD 9 WASHINGTON PARK 9 GRAND BOULEVARD 9 GRAND BOULEVARD 1 GRAND BOULEVARD 1 GRAND BOULEVARD 1 GRAND BOULEVARD 2 GRAND BOULEVARD 3 GRAND BOULEVARD 3 GRAND BOULEVARD 4 GRAND BOULEVARD 5 GRAND BOULEVARD 5 GRAND BOULEVARD 6 GRAND BOULEVARD 7 GRAND BOULEVARD | Partially Verified - Partially Verified - Unverified - Partially Verified - Unverified - Unverified - Partially Verified - | - |
| 20-9-212-031-0000 17-34-318-012-0000 17-34-318-012-0000 20-13-22-022-0000 20-16-200-036-0000 20-19-201-023-0000 20-09-201-023-0000 20-09-401-004-0000 20-09-401-004-0000 20-09-211-049-0000 20-09-211-049-0000 20-10-301-046-0000 17-34-318-014-0000 20-03-316-016-0000 17-34-318-014-0000 20-03-316-016-0000 20-03-316-016-0000 20-03-316-016-0000 20-03-3109-003-0000 20-10-101-0000 20-10-101-0000 20-10-101-0000 20-10-101-0000 20-10-104-0000 20-10-104-0000 20-03-307-007-0000 17-34-306-028-0000 20-03-102-015-0000 | 3729 S GILES AVE 4640 S VINCENNES AVE 4640 S VINCENNES AVE 4640 S VINCENNES AVE 5560 S SHIELDS AVE 5135 S CALUMET AVE 4742 S PRINCETON AVE 4317 S CALUMET AVE 3928 S INDIANA AVE 3919 W 5157 PL 4953 S PRINCETON AVE 4950 S PRINCETON AVE 4950 S PRINCETON AVE 4502 S CALUMET AVE 3733 S GILES AVE 4015 S INDIANA AVE 5341 S PRAIRIE AVE 4314 S VERNON AVE 5361 E 45TH ST 4837 S CALUMET AVE 4739 S PRAIRIE AVE 4413 S WABASH AVE 4642 S WABASH AVE 3642 S WABASH AVE 3622 S WABASH AVE 3926 S INDIANA AVE 5021 S PRAIRIE AVE | Owned by City | RM-5 RM-5 RM-5 RS-3 RS-3 RM-5 RM-5 RM-5 RS-3 RS-3 RM-5 RM-5 RM-5 RM-5 RM-5 RM-5 RM-5 RM-5 | 3 DOUGLAS 3 GRAND BOULEVARD 3 DOUGLAS 3 ENGLEWOOD 3 WASHINGTON PARK 3 FULLER PARK 3 GRAND BOULEVARD 3 GRAND BOULEVARD 3 FULLER PARK 3 GRAND BOULEVARD 3 WASHINGTON PARK 3 GRAND BOULEVARD 3 WASHINGTON PARK 3 GRAND BOULEVARD 3 WASHINGTON PARK 3 GRAND BOULEVARD | Partially Verified - Partially Verified - Unverified - Partially Verified - Unverified - Partially Verified - | - |
| 20-09-212-031-0000 17-34-318-012-0000 17-34-318-012-0000 20-16-200-036-0000 20-16-200-036-0000 20-09-201-023-0000 20-09-201-023-0000 20-09-401-004-0000 20-09-401-004-0000 20-09-211-049-0000 20-10-301-046-0000 20-10-301-046-0000 20-10-316-016-0000 17-34-318-014-0000 20-03-316-016-0000 20-03-316-016-0000 20-03-316-016-0000 20-03-409-0000 20-10-312-013-0000 20-10-312-013-0000 20-10-312-013-0000 20-10-310-0000 20-10-310-0000 20-10-104-008-0000 20-10-310-015-0000 20-10-310-015-0000 20-10-101-015-0000 20-10-101-015-0000 20-10-101-015-0000 20-10-101-015-0000 20-10-101-015-0000 20-10-101-00000 20-10-101-00000 20-10-101-00000 20-10-101-00000 20-10-101-00000 20-10-101-00000 20-10-101-00000 20-10-101-00000 20-10-101-00000 20-10-101-00000 20-10-101-00000 | 3729 S GILES AVE 4640 S VINCENNES AVE 4640 S VINCENNES AVE 4640 S SHIELDS AVE 5560 S SHIELDS AVE 5135 S CALUMET AVE 4742 S PRINCETON AVE 4317 S CALUMET AVE 3928 S INDIANA AVE 319 W 515T PL 4953 S PRINCETON AVE 4950 S PRINCETON AVE 4950 S PRINCETON AVE 4502 S CALUMET AVE 4502 S CALUMET AVE 4502 S CALUMET AVE 4503 S CALUMET AVE 4503 S CALUMET AVE 4504 S CALUMET AVE 4505 S INDIANA AVE 5609 S LAFAYETTE AVE 631 E 45TH ST 4837 S CALUMET AVE 4739 S PRAIRIE AVE 4413 S WABASH AVE 3926 S INDIANA AVE 5021 S PRAIRIE AVE 5255 S INDIANA AVE | Owned by City | RM-5 RM-5 RM-5 RM-5 RS-3 RM-5 RS-3 RM-5 RS-3 RS-3 RS-3 RM-5 RM-5 RM-5 RM-5 RM-5 RM-5 RM-5 RM-5 | 3 DOUGLAS 3 GRAND BOULEVARD 3 DOUGLAS 3 ENGLEWOOD 3 WASHINGTON PARK 3 FULLER PARK 3 GRAND BOULEVARD 3 GRAND BOULEVARD 3 FULLER PARK 3 GRAND BOULEVARD 3 WASHINGTON PARK 3 GRAND BOULEVARD 3 WASHINGTON PARK 3 GRAND BOULEVARD 3 WASHINGTON PARK 3 GRAND BOULEVARD | Partially Verified - Unverified - Partially Verified - | - |
| 20-09-212-031-0000 17-34-318-012-0000 17-34-318-012-0000 20-03-422-022-0000 17-34-322-042-0000 20-16-200-036-0000 20-09-201-023-0000 20-03-305-003-0000 20-09-212-032-0000 20-09-212-032-0000 20-09-212-032-0000 20-09-212-032-0000 20-09-212-032-0000 20-03-109-0000 20-10-301-046-0000 20-03-109-003-0000 20-10-312-013-0000 20-10-312-013-0000 20-10-312-013-0000 20-10-312-013-0000 20-10-312-013-0000 20-10-312-013-0000 20-10-104-008-0000 20-10-104-008-0000 20-10-104-008-0000 20-10-104-008-0000 20-10-122-004-0000 20-09-310-002-00000 20-09-310-002-00000 20-09-310-002-00000 | 3729 S GILES AVE 4640 S VINCENNES AVE 4640 S VINCENNES AVE 4640 S VINCENNES AVE 5560 S SHIELDS AVE 5135 S CALUMET AVE 4742 S PRINCETON AVE 4317 S CALUMET AVE 3928 S INDIANA AVE 319 W 515T PL 4953 S PRINCETON AVE 4950 S PRINCETON AVE 4950 S PRINCETON AVE 5158 S MICHIGAN AVE 5361 S GILES AVE 4502 S CALUMET AVE 3733 S GILES AVE 4501 S FARIRIE AVE 4314 S VERNON AVE 5609 S LAFAYETTE AVE 631 E 45TH ST 4837 S CALUMET AVE 4739 S PRAIRIE AVE 4413 S WABASH AVE 4413 S WABASH AVE 4612 S WABASH AVE 5021 S PRAIRIE AVE 5022 S UNION AVE | Owned by City | RM-5 RM-5 RM-5 RM-5 RM-5 RM-5 RM-5 RM-5 | 3 DOUGLAS 3 GRAND BOULEVARD 3 DOUGLAS 3 ENGLEWOOD 3 WASHINGTON PARK 3 FULLER PARK 3 GRAND BOULEVARD 3 FULLER PARK 3 GRAND BOULEVARD 3 DOUGLAS 5 GRAND BOULEVARD 3 WASHINGTON PARK 4 GRAND BOULEVARD 5 GRAND BOULEVARD 6 GRAND BOULEVARD 7 GRAND BOULEVARD 8 GRAND BOULEVARD 9 GRAND BOULEVARD 9 GRAND BOULEVARD 10 GRAND BOULEVARD 11 GRAND BOULEVARD 12 GRAND BOULEVARD 13 GRAND BOULEVARD 13 GRAND BOULEVARD 14 GRAND BOULEVARD 15 GRAND BOULEVARD 16 GRAND BOULEVARD 17 GRAND BOULEVARD 18 GRAND BOULEVARD | Partially Verified - | - |
| 20-9-212-031-0000 17-34-318-012-0000 17-34-318-012-0000 20-03-422-022-0000 20-16-200-036-0000 20-09-201-023-0000 20-09-201-023-0000 20-09-401-004-0000 20-09-401-004-0000 20-09-211-049-0000 20-10-301-046-0000 20-10-301-046-0000 20-03-316-016-0000 17-34-318-014-0000 20-03-316-016-0000 20-03-310-0109-0000 20-10-111-029-0000 20-10-111-029-0000 20-10-111-029-0000 20-10-112-0000 20-10-112-0000 20-10-112-0000 20-10-112-0000 20-10-112-0000 20-10-112-0000 20-10-112-0000 20-10-112-0000 20-10-112-0000 20-10-112-00000 20-10-112-00000 20-10-112-00000 20-10-112-00000 20-10-112-000000 20-10-112-00000 20-10-112-0000000 20-10-112-0000000000 | 3729 S GILES AVE 4640 S VINCENNES AVE 4640 S VINCENNES AVE 4640 S VINCENNES AVE 5560 S SHIELDS AVE 5135 S CALUMET AVE 4742 S PRINCETON AVE 4317 S CALUMET AVE 3928 S INDIANA AVE 319 W 515T PL 4953 S PRINCETON AVE 4950 S PRINCETON AVE 4500 S CALUMET AVE 4502 S CALUMET AVE 4502 S CALUMET AVE 4502 S CALUMET AVE 4504 S CALUMET AVE 4513 S PRINCETON AVE 5341 S PRAIRIE AVE 4314 S VERNON AVE 5341 S PRAIRIE AVE 631 E 45TH ST 4837 S CALUMET AVE 4739 S PRAIRIE AVE 4413 S WABASH AVE 4413 S WABASH AVE 4622 S WABASH AVE 5021 S PRAIRIE AVE 5031 S PRAIRIE AVE 5031 S PRAIRIE AVE 5031 S PRAIRIE AVE 5031 S PRAIRIE AVE 5032 S UNION AVE 5031 S CALUMET AVE 5035 S CALUMET AVE | Owned by City | RM-5 RM-5 RM-5 RS-3 RS-3 RM-5 RM-5 RM-5 RS-3 RS-3 RM-5 RM-5 RM-5 RM-5 RM-5 RM-5 RM-5 RM-5 | 3 DOUGLAS 3 GRAND BOULEVARD 3 DOUGLAS 3 ENGLEWOOD 3 WASHINGTON PARK 3 FULLER PARK 3 GRAND BOULEVARD 3 GRAND BOULEVARD 3 FULLER PARK 3 GRAND BOULEVARD 3 WASHINGTON PARK 3 GRAND BOULEVARD 3 WASHINGTON PARK 3 GRAND BOULEVARD 3 WASHINGTON PARK 3 GRAND BOULEVARD 3 RAND BOULEVARD | Partially Verified - Partially Verified - Unverified - Partially Verified - Unverified - Partially Verified - | - |
| 20-9-212-031-0000 17-34-318-012-0000 17-34-318-012-0000 20-03-422-022-0000 17-34-322-042-0000 20-16-200-036-0000 20-09-201-023-0000 20-09-201-023-0000 20-09-212-032-0000 20-09-212-032-0000 20-09-211-049-0000 20-10-301-046-0000 20-10-301-046-0000 20-03-316-016-0000 17-34-318-014-0000 20-03-316-016-0000 20-03-3109-003-0000 20-10-011-029-0000 20-10-111-029-0000 20-10-111-029-0000 20-10-111-029-0000 20-10-112-0000 20-03-3109-010-0000 20-03-3109-010-012-0000 20-03-3109-010-012-0000 20-03-3109-010-010-0000 20-03-3109-010-010-0000 20-03-3109-010-0000 20-03-3109-010-0000 20-03-3109-010-0000 20-03-3109-010-0000 20-03-3109-010-0000 20-03-3109-010-0000 20-03-3109-010-0000 20-03-3109-0000 20-03-3109-00000 20-03-3108-010-0000 20-03-3108-010-0000 20-03-3108-010-0000 20-03-3108-010-0000 20-03-3108-010-0000 20-03-3108-010-0000 20-03-3108-010-0000 20-03-3108-010-0000 | 3729 S GILES AVE 4640 S VINCENNES AVE 4640 S VINCENNES AVE 4640 S VINCENNES AVE 5560 S SHIELDS AVE 5135 S CALUMET AVE 4742 S PRINCETON AVE 4317 S CALUMET AVE 319 W 51ST PL 4953 S PRINCETON AVE 4950 S PRINCETON AVE 4950 S PRINCETON AVE 4950 S PRINCETON AVE 4501 S A MICHIGAN AVE 4502 S CALUMET AVE 4502 S CALUMET AVE 4502 S CALUMET AVE 4503 S PRINCETON AVE 4503 S FORLETON AVE 5188 S MICHIGAN AVE 5341 S PRAIRIE AVE 4314 S VERNON AVE 5609 S LAFAVETTE AVE 6331 E 45TH ST 4837 S CALUMET AVE 4739 S PRAIRIE AVE 4739 S PRAIRIE AVE 4739 S PRAIRIE AVE 4739 S PRAIRIE AVE 5609 S INDIANA AVE 5001 S PRAIRIE AVE 5255 S UNION AVE 5215 S CALUMET AVE 4558 S CHAMPLAIN AVE 4558 S CHAMPLAIN AVE 5616 S LA SALLE ST 5633 S PRERY AVE | Owned by City | RM-5 RM-5 RM-5 RM-5 RM-5 RM-5 RM-5 RM-5 | 3 DOUGLAS 3 GRAND BOULEVARD 3 DOUGLAS 3 ENGLEWOOD 3 WASHINGTON PARK 3 FULLER PARK 3 GRAND BOULEVARD 3 GRAND BOULEVARD 3 FULLER PARK 3 GRAND BOULEVARD 3 WASHINGTON PARK 3 GRAND BOULEVARD 3 WASHINGTON PARK 3 GRAND BOULEVARD 3 WASHINGTON PARK 3 GRAND BOULEVARD 4 GRAND BOULEVARD 5 GRAND BOULEVARD 5 GRAND BOULEVARD 6 GRAND BOULEVARD 7 GRAND BOULEVARD 7 GRAND BOULEVARD 8 GRAND BOULEVARD 9 GRAND BOULEVARD | Partially Verified - | - |
| 20-09-212-031-0000 17-34-318-012-0000 17-34-318-012-0000 20-16-200-036-0000 20-16-200-036-0000 20-09-201-023-0000 20-09-201-023-0000 20-09-212-032-0000 20-09-212-032-0000 20-09-211-049-0000 20-09-211-049-0000 20-09-211-049-0000 20-10-310-0000 20-10-310-0000 20-10-310-0000 20-10-312-013-0000 20-10-312-013-0000 20-10-312-013-0000 20-10-312-013-0000 20-10-312-013-0000 20-10-312-013-0000 20-10-112-020-0000 20-10-110-029-0000 20-10-110-029-0000 20-10-110-029-0000 20-10-112-0000 20-10-112-0000 20-10-112-0000 20-10-112-0000 20-10-112-0000 20-10-112-0000 20-10-112-0000 20-10-112-0000 20-10-112-0000 20-10-112-0000 20-10-112-0000 20-10-112-0000 20-10-112-0000 20-10-112-0000 20-10-112-0000 20-10-112-00000 20-10-112-0000 20-10-102-0000 20-10-102-0000 20-10-102-0000 20-10-102-0000 20-10-102-0000 20-10-102-0000 20-10-102-0000 20-10-102-0000 20-10-102-0000 20-10-102-0000 20-10-10000 | 3729 S GILES AVE 4640 S VINCENNES AVE 4640 S VINCENNES AVE 4640 S VINCENNES AVE 5560 S SHIELDS AVE 5135 S CALUMET AVE 4742 S PRINCETON AVE 4317 S CALUMET AVE 3928 S INDIANA AVE 319 W 515T PL 4953 S PRINCETON AVE 4950 S PRINCETON AVE 4950 S PRINCETON AVE 4502 S CALUMET AVE 4502 S CALUMET AVE 4502 S CALUMET AVE 4502 S CALUMET AVE 4503 S CALUMET AVE 4503 S CALUMET AVE 4504 S CALUMET AVE 4504 S CALUMET AVE 4504 S CALUMET AVE 4505 S INDIANA AVE 5341 S PRAIRIE AVE 4314 S VERNON AVE 5609 S LAFAYETTE AVE 631 E 45TH ST 4375 S CALUMET AVE 4739 S PRAIRIE AVE 4413 S WABASH AVE 3926 S INDIANA AVE 5021 S PRAIRIE AVE 5255 S UNION AVE 5221 S UNION AVE 5221 S UNION AVE 5253 S CALUMET AVE 4558 S CHAMPLAIN AVE 5616 S LA SALLE ST 5633 S PERRY AVE 5231 S CALUMET AVE | Owned by City | RM-5 RM-5 RM-5 RM-5 RM-5 RM-5 RM-5 RM-5 | 3 DOUGLAS 3 GRAND BOULEVARD 3 DOUGLAS 3 ENGLEWOOD 3 WASHINGTON PARK 3 FULLER PARK 3 GRAND BOULEVARD 3 FULLER PARK 4 FULLER PARK 5 FULLER PARK 6 FULLER PARK 6 FULLER PARK 7 FULLER PARK 8 WASHINGTON PARK 9 GRAND BOULEVARD 9 WASHINGTON PARK 9 GRAND BOULEVARD 10 WASHINGTON PARK 10 GRAND BOULEVARD 10 GRAND BOULEVARD 11 GRAND BOULEVARD 11 GRAND BOULEVARD 12 GRAND BOULEVARD 13 GRAND BOULEVARD 14 GRAND BOULEVARD 15 GRAND BOULEVARD 16 GRAND BOULEVARD 17 GRAND BOULEVARD 17 GRAND BOULEVARD 18 GRAND BOULEVARD 28 GRAND BOULEVARD 28 GRAND BOULEVARD 38 GRAND BOULEVARD 39 GRAND BOULEVARD 31 GRAND BOULEVARD 31 GRAND BOULEVARD 31 GRAND BOULEVARD 31 GRAND BOULEVARD 32 GRAND BOULEVARD 33 GRAND BOULEVARD 34 GRAND BOULEVARD 35 GRAND BOULEVARD 36 GRAND BOULEVARD 37 GRAND BOULEVARD 38 GRAND BOULEVARD | Partially Verified - Unverified - Partially Verified - | - |
| 20-09-212-031-0000 17-34-318-012-0000 17-34-318-012-0000 20-03-422-022-0000 17-34-322-042-0000 20-16-200-036-0000 20-09-201-023-0000 20-09-201-023-0000 20-09-401-004-0000 20-09-401-004-0000 20-09-211-049-0000 20-10-301-046-0000 17-34-318-014-0000 17-34-318-014-0000 20-03-316-016-0000 17-34-318-014-0000 20-03-310-003-0000 20-03-109-003-0000 20-03-109-003-0000 20-03-109-003-0000 20-03-109-003-0000 20-03-109-003-0000 20-03-109-003-0000 20-03-109-003-0000 20-03-109-003-0000 20-03-109-0000 20-03-109-0000 20-03-109-0000 20-03-109-0000 20-03-109-0000 20-03-109-0000 20-03-109-0000 20-03-109-0000 20-03-109-0000 20-03-109-0000 20-03-109-00000 20-03-109-00000 20-03-109-00000 20-03-109-00000 20-03-109-00000 20-03-109-00000 20-03-109-00000 20-03-109-00000 20-03-109-00000 20-03-109-00000 20-03-109-00000 20-03-109-00000 20-03-109-00000 20-03-109-00000 20-03-109-00000 20-03-109-00000 20-03-109-00000 20-03-11-005-00000 20-03-10-005-00000 20-03-10-005-00000 20-03-10-005-00000 20-03-10-005-00000 | 3729 S GILES AVE 4640 S VINCENNES AVE 4640 S VINCENNES AVE 4640 S VINCENNES AVE 5560 S SHIELDS AVE 5135 S CALUMET AVE 4317 S CALUMET AVE 4317 S CALUMET AVE 3928 S INDIANA AVE 319 W 515T PL 4953 S PRINCETON AVE 4950 S PRINCETON AVE 4500 S CALUMET AVE 4502 S CALUMET AVE 4502 S CALUMET AVE 4502 S CALUMET AVE 4502 S CALUMET AVE 4503 S GILES AVE 4015 S INDIANA AVE 5341 S PRAIRIE AVE 4314 S VERNON AVE 5609 S LAFAYETTE AVE 631 E 45TH ST 4837 S CALUMET AVE 4413 S WABASH AVE 4413 S WABASH AVE 4612 S WABASH AVE 5021 S PRAIRIE AVE 5021 S PRAIRIE AVE 5021 S PRAIRIE AVE 5021 S CALUMET AVE 5025 S UNION AVE 5021 S CALUMET AVE 5038 S CRAMPLAIN AVE 5045 S CALUMET AVE 5058 S CHAMPLAIN AVE 5058 S CHAMPLAIN AVE 5616 S LA SALLE ST 5633 S PERRY AVE 5219 S CALUMET AVE 4407 S CALUMET AVE | Owned by City | RM-5 RM-5 RM-5 RM-5 RM-5 RM-5 RM-5 RM-5 | 3 DOUGLAS 3 GRAND BOULEVARD 3 DOUGLAS 3 ENGLEWOOD 3 WASHINGTON PARK 3 FULLER PARK 3 GRAND BOULEVARD 3 GRAND BOULEVARD 3 FULLER PARK 3 GRAND BOULEVARD 3 WASHINGTON PARK 4 GRAND BOULEVARD 5 WASHINGTON PARK 5 GRAND BOULEVARD 6 GRAND BOULEVARD 7 GRAND BOULEVARD 8 GRAND BOULEVARD 9 GRAND BOULEVARD 9 GRAND BOULEVARD 10 GRAND BOULEVARD 11 GRAND BOULEVARD 12 GRAND BOULEVARD 13 GRAND BOULEVARD 14 GRAND BOULEVARD 15 GRAND BOULEVARD 16 GRAND BOULEVARD 17 GRAND BOULEVARD 18 GRAND BOULEVARD 19 GRAND BOULEVARD 19 GRAND BOULEVARD 20 GRAND BOULEVARD 3 GRAND BOULEVARD 4 GRAND BOULEVARD 5 GRAND BOULEVARD 5 GRAND BOULEVARD 6 GRAND BOULEVARD 7 SEMENTIFY OF THE PARK 7 SEMENTIFY | Partially Verified - | - |
| 20-09-212-031-0000 17-34-318-012-0000 17-34-318-012-0000 20-03-422-022-0000 17-34-322-042-0000 20-16-200-036-0000 20-09-201-023-0000 20-09-201-023-0000 20-09-212-032-0000 20-09-212-032-0000 20-09-211-049-0000 20-10-301-046-0000 20-10-301-046-0000 20-03-3109-003-0000 20-10-301-0040-0000 20-10-301-040-0000 20-10-301-040-0000 20-10-104-008-0000 20-10-111-029-0000 20-10-111-029-0000 20-10-112-004-0000 20-10-3109-0010-0000 20-10-3109-0010-0000 20-10-3109-0010-0000 20-10-3109-0000 20-10-3109-0000 20-10-3109-0000 20-10-3109-0000 20-10-3109-0000 20-10-3109-0000 20-10-3109-0000 20-10-3109-0000 20-10-3109-0000 20-10-3109-0000 20-10-3109-0000 20-10-3109-0000 20-10-3109-0000 20-10-3109-0000 20-10-3109-0000 20-10-3109-0000 20-10-3109-0000 20-10-306-025-0000 20-10-306-025-0000 20-03-3100-0000 20-10-306-025-0000 20-03-3100-0000 20-10-306-025-0000 20-03-3100-0000 | 3729 S GILES AVE 4640 S VINCENNES AVE 4640 S VINCENNES AVE 4640 S VINCENNES AVE 5560 S SHIELDS AVE 5560 S SHIELDS AVE 5135 S CALUMET AVE 4742 S PRINCETON AVE 4317 S CALUMET AVE 3928 S INDIANA AVE 319 W 51ST PL 4953 S PRINCETON AVE 4950 S PRINCETON AVE 4950 S PRINCETON AVE 4950 S PRINCETON AVE 4502 S CALUMET AVE 4502 S CALUMET AVE 4503 S CALUMET AVE 4503 S CALUMET AVE 4314 S VERNON AVE 5341 S PRAIRIE AVE 4314 S VERNON AVE 5609 S LAFAVETTE AVE 631 E 45TH ST 4837 S CALUMET AVE 4739 S PRAIRIE AVE 4413 S WABASH AVE 3926 S INDIANA AVE 5021 S PRAIRIE AVE 5255 S UNION AVE 5212 S UNION AVE 5215 S UNION AVE 5261 S LASALLEST 5633 S PERRY AVE 5219 S CALUMET AVE 4558 S CHAMPLAIN AVE 5616 S LA SALLEST 5633 S PERRY AVE 5219 S CALUMET AVE | Owned by City | RM-5 RM-5 RM-5 RM-5 RS-3 RM-5 RS-3 RM-5 RS-3 RS-3 RS-3 RM-5 RM-5 RM-5 RM-5 RM-5 RM-5 RM-5 RM-5 | 3 DOUGLAS 3 GRAND BOULEVARD 3 DOUGLAS 3 ENGLEWOOD 3 WASHINGTON PARK 3 GRAND BOULEVARD 3 FULLER PARK 3 GRAND BOULEVARD 3 FULLER PARK 3 GRAND BOULEVARD 3 GRAND BOULEVARD 4 GRAND BOULEVARD 5 GRAND BOULEVARD 5 GRAND BOULEVARD 6 GRAND BOULEVARD 7 GRAND BOULEVARD | Partially Verified - | - |
| 20-09-212-031-0000 17-34-318-012-0000 20-03-422-022-0000 17-34-318-012-0000 20-16-200-036-0000 20-16-200-036-0000 20-09-201-023-0000 20-09-201-023-0000 20-09-212-032-0000 20-09-212-032-0000 20-09-211-049-0000 20-09-211-049-0000 20-10-310-010-0000 20-10-316-016-0000 20-10-316-010-0000 20-10-312-013-0000 20-10-312-013-0000 20-10-312-013-0000 20-10-312-013-0000 20-10-312-013-0000 20-10-312-0000 20-10-112-020-0000 20-10-110-020-0000 20-10-110-020-0000 20-10-110-020-0000 20-10-112-0000 20-10-112-0000 20-10-112-0000 20-10-112-0000 20-10-112-0000 20-10-112-0000 20-10-112-0000 20-10-112-0000 20-10-112-0000 20-10-112-0000 20-10-104-0000 20-10-104-0000 20-10-104-0000 20-10-104-0000 20-10-104-0000 20-10-104-0000 20-10-104-0000 20-10-104-0000 20-10-105-0000 20-10-105-0000 20-10-105-0000 20-10-105-0000 20-10-30-0000 20-10-30-0000 | 3729 S GILES AVE 4640 S VINCENNES AVE 4640 S VINCENNES AVE 4640 S VINCENNES AVE 5560 S SHIELDS AVE 5135 S CALUMET AVE 4742 S PRINCETON AVE 4317 S CALUMET AVE 3928 S INDIANA AVE 319 W 515T PL 4953 S PRINCETON AVE 4950 S PRINCETON AVE 4950 S PRINCETON AVE 4502 S CALUMET AVE 4502 S CALUMET AVE 4502 S CALUMET AVE 4502 S CALUMET AVE 4503 S INDIANA AVE 5131 S PRAIRIE AVE 4314 S VERNON AVE 5609 S LAFAVETTE AVE 631 E 45TH ST 4373 S CALUMET AVE 4739 S PRAIRIE AVE 5021 S PRAIRIE AVE 5021 S PRAIRIE AVE 5021 S PRAIRIE AVE 5021 S CALUMET AVE 5031 S CALUMET AVE 5031 S CALUMET AVE 5032 S CALUMET AVE 5033 S PRAIRIE AVE 5034 S VABASH AVE 5035 S CHAMPLAIN AVE 5035 S CHAMPLAIN AVE 5036 S A S CALUMET AVE 4075 C ALUMET AVE | Owned by City | RM-5 RM-5 RM-5 RM-5 RM-5 RM-5 RM-5 RM-5 | 3 DOUGLAS 3 GRAND BOULEVARD 3 DOUGLAS 3 ENGLEWOOD 3 WASHINGTON PARK 3 GRAND BOULEVARD 3 GRAND BOULEVARD 3 GRAND BOULEVARD 3 FULLER PARK 4 WASHINGTON PARK 5 GRAND BOULEVARD 6 WASHINGTON PARK 7 GRAND BOULEVARD 7 GRAND BOULEVARD 8 GRAND BOULEVARD 9 GRAND BOULEVARD 9 GRAND BOULEVARD 1 GRAND BOULEVARD 1 GRAND BOULEVARD 1 GRAND BOULEVARD 2 GRAND BOULEVARD 3 GRAND BOULEVARD 4 GRAND BOULEVARD 5 GRAND BOULEVARD 6 GRAND BOULEVARD 7 GRAND BOULEVARD 7 GRAND BOULEVARD 8 GRAND BOULEVARD 9 GRAND BOULEVARD | Partially Verified - Unverified - Unverified - Partially Verified - | - |
| 20-99-212-031-0000 17-34-318-012-0000 17-34-318-012-0000 20-03-422-022-0000 20-16-200-036-0000 20-09-201-023-0000 20-09-201-023-0000 20-09-401-004-0000 20-09-401-004-0000 20-09-211-049-0000 20-09-211-049-0000 20-09-211-049-0000 20-09-211-049-0000 20-09-211-049-0000 20-09-211-049-0000 20-09-211-049-0000 20-09-211-049-0000 20-09-211-049-0000 20-09-211-049-0000 20-09-211-049-0000 20-09-211-049-0000 20-09-211-049-0000 20-09-210-0000 20-09-210-0000 20-09-210-0000 20-09-210-0000 20-09-310-021-0000 20-09-310-021-0000 20-09-310-021-0000 20-09-310-021-0000 20-09-310-021-0000 20-09-310-021-0000 20-09-310-021-0000 20-09-310-021-0000 20-09-310-021-0000 20-09-310-021-0000 20-09-310-021-0000 20-09-310-021-0000 20-09-310-021-0000 20-09-310-021-0000 20-09-310-001-0000 20-09-310-001-0000 20-09-310-001-0000 20-09-310-001-0000 20-09-310-001-0000 20-09-310-001-0000 | 3729 S GILES AVE 4640 S VINCENNES AVE 4640 S VINCENNES AVE 4640 S VINCENNES AVE 5560 S SHIELDS AVE 5135 S CALUMET AVE 4742 S PRINCETON AVE 4317 S CALUMET AVE 319 V 515T PL 4953 S PRINCETON AVE 4950 S PRINCETON AVE 4950 S PRINCETON AVE 4500 S CALUMET AVE 3733 S GILES AVE 4502 S CALUMET AVE 3733 S GILES AVE 4501 S FINDIANA AVE 5341 S PRAIRIE AVE 4314 S VERNON AVE 5609 S LAFAYETTE AVE 631 E 45TH ST 4837 S CALUMET AVE 4739 S PRAIRIE AVE 4413 S WABASH AVE 4612 S WABASH AVE 5021 S FRAIRIE AVE 5255 S UNION AVE 5021 S PRAIRIE AVE 5255 S UNION AVE 5021 S FRAIRIE AVE 5255 S UNION AVE 5021 S CALUMET AVE 5031 S FRAIRIE AVE 5255 S UNION AVE 5021 S CALUMET AVE 5031 S FRAIRIE AVE 5255 S UNION AVE 5021 S CALUMET AVE 5031 S CALUMET AVE 5255 S CHAMPLAIN AVE 5616 S LA SALLE ST 5633 S PERRY AVE 5219 S CALUMET AVE 4407 S CALUMET AVE 4407 S CALUMET AVE 4407 S CALUMET AVE 4407 S CALUMET AVE | Owned by City | RM-5 RM-5 RM-5 RM-5 RM-5 RM-5 RM-5 RM-5 | 3 DOUGLAS 3 GRAND BOULEVARD 3 DOUGLAS 3 ENGLEWOOD 3 WASHINGTON PARK 3 FULLER PARK 3 GRAND BOULEVARD 3 GRAND BOULEVARD 3 FULLER PARK 3 GRAND BOULEVARD 3 WASHINGTON PARK 4 GRAND BOULEVARD 5 WASHINGTON PARK 5 GRAND BOULEVARD 6 GRAND BOULEVARD 7 GRAND BOULEVARD 8 GRAND BOULEVARD 9 GRAND BOULEVARD 9 GRAND BOULEVARD 10 GRAND BOULEVARD 11 GRAND BOULEVARD 12 GRAND BOULEVARD 13 GRAND BOULEVARD 14 GRAND BOULEVARD 15 GRAND BOULEVARD 16 GRAND BOULEVARD 17 GRAND BOULEVARD 18 GRAND BOULEVARD 19 GRAND BOULEVARD 20 GRAND BOULEVARD 3 GRAND BOULEVARD 4 GRAND BOULEVARD 5 GRAND BOULEVARD 5 GRAND BOULEVARD 6 GRAND BOULEVARD 7 SEWEITY 7 GRAND BOULEVARD 7 SEWEITY 7 GRAND BOULEVARD 7 SEWEITY 7 GRAND BOULEVARD | Partially Verified - | - |
| 20-09-212-031-0000 17:34-318-012-0000 17:34-318-012-0000 20-03-422-022-0000 17:34-322-042-0000 20-16-200-036-0000 20-09-201-023-0000 20-09-201-023-0000 20-09-211-049-0000 20-09-212-032-0000 20-09-211-049-0000 20-10-301-046-0000 20-10-301-046-0000 20-03-3109-0000 20-10-312-0000 20-03-3109-0000 20-10-312-0000 20-10-312-0000 20-10-3109-0000 20-10-3109-0000 20-10-3109-0000 20-10-3109-0000 20-10-3109-0000 20-10-3109-0000 20-10-3109-0000 20-10-3109-0000 20-3109-0000 20-3109-0000 20-3109-0000 20-3109-0000 20-3109-0000 20-3109-0000 20-3109-0000 20-3109-0000 20-3109-0000 20-3109-0000 20-3109-0000 20-3109-0000 20-3109-0000 20-3109-0000 20-3109-0000 20-3109-0000 20-3109-0000 20-3109-0000 20-3109-0000 20-3109-0000 20-3109-0000 20-3109-0000 20-311-004-0000 20-311-004-0000 20-311-004-0000 20-33-109-016-0000 20-33-109-016-0000 20-33-109-016-0000 20-33-109-016-0000 | 3729 S GILES AVE 4640 S VINCENNES AVE 4640 S VINCENNES AVE 4640 S VINCENNES AVE 5560 S SHIELDS AVE 5135 S CALUMET AVE 4742 S PRINCETON AVE 4317 S CALUMET AVE 3928 S INDIANA AVE 319 W 51ST PL 4953 S PRINCETON AVE 4950 S PRINCETON AVE 4950 S PRINCETON AVE 4502 S CALUMET AVE 4502 S CALUMET AVE 4502 S CALUMET AVE 4503 S CALUMET AVE 4503 S CALUMET AVE 4503 S CALUMET AVE 4314 S VERNON AVE 5341 S PRAIRIE AVE 4314 S VERNON AVE 5609 S LAFAVETTE AVE 631 E 45TH ST 4837 S CALUMET AVE 4739 S PRAIRIE AVE 4739 S PRAIRIE AVE 4739 S PRAIRIE AVE 4739 S PRAIRIE AVE 5255 S UNION AVE 5221 S UNION AVE 5221 S UNION AVE 5231 S UNION AVE 5253 S PERRY AVE 5253 S PERRY AVE 5253 S PERRY AVE 5253 S PRAIRIE AVE 4407 S CALUMET AVE | Owned by City | RM-5 RM-5 RM-5 RS-3 RM-5 RS-3 RM-5 RS-3 RS-3 RS-3 RS-3 RS-3 RM-5 RM-5 RM-5 RM-5 RM-5 RM-5 RM-5 RM-5 | 3 DOUGLAS 3 GRAND BOULEVARD 3 DOUGLAS 3 ENGLEWOOD 3 WASHINGTON PARK 3 GRAND BOULEVARD 3 GRAND BOULEVARD 3 GRAND BOULEVARD 3 FULLER PARK 3 GRAND BOULEVARD 3 GRAND BOULEVARD 4 GRAND BOULEVARD 5 GRAND BOULEVARD 5 GRAND BOULEVARD 6 GRAND BOULEVARD 7 GRAND BOULEVARD 7 GRAND BOULEVARD 8 GRAND BOULEVARD 9 GRAND BOULEVARD 9 GRAND BOULEVARD 1 GRAND BOULEVARD 1 GRAND BOULEVARD 1 GRAND BOULEVARD 2 GRAND BOULEVARD 3 GRAND BOULEVARD 4 GRAND BOULEVARD 5 GRAND BOULEVARD 6 GRAND BOULEVARD 7 GRAND BOULEVARD 7 GRAND BOULEVARD 8 GRAND BOULEVARD 9 GRAND BOULEVARD | Partially Verified - | - |
| 20-9-212-031-0000 17-34-318-012-0000 17-34-318-012-0000 20-16-200-036-0000 20-16-200-036-0000 20-19-201-023-0000 20-03-305-003-0000 20-03-305-003-0000 20-03-305-003-0000 20-09-212-032-0000 20-09-211-049-0000 20-09-211-049-0000 20-10-301-046-0000 20-03-316-016-0000 20-03-316-016-0000 20-03-316-010-0000 20-10-312-013-0000 20-10-312-013-0000 20-10-312-013-0000 20-10-312-013-0000 20-10-110-029-0000 20-10-110-029-0000 20-10-110-029-0000 20-10-110-029-0000 20-10-110-029-0000 20-10-128-007-0000 20-10-128-007-0000 20-10-128-007-0000 20-10-128-007-0000 20-10-129-0000 20-10-123-007-0000 20-10-123-007-0000 20-10-131-009-0000 20-10-131-009-0000 20-10-131-009-0000 20-10-131-009-0000 20-10-130-009-310-0000 20-10-130-009-310-0000 20-10-130-009-310-0000 20-10-10-0000 20-10-10-0000 20-10-10-0000 20-10-10-0000 20-10-10-0000 20-10-10-0000 20-03-311-004-0000 20-03-311-004-0000 20-03-421-024-0000 20-03-421-024-0000 20-03-421-024-0000 20-03-110-010-0000 20-03-110-0000 | 3729 S GILES AVE 4640 S VINCENNES AVE 4640 S VINCENNES AVE 4640 S VINCENNES AVE 5560 S SHIELDS AVE 5135 S CALUMET AVE 4742 S PRINCETON AVE 4317 S CALUMET AVE 3928 S INDIANA AVE 319 W 515T PL 4953 S PRINCETON AVE 4950 S PRINCETON AVE 4503 S PRINCETON AVE 4503 S PRINCETON AVE 4503 S CALUMET AVE 4503 S CALUMET AVE 4503 S CALUMET AVE 4503 S CALUMET AVE 4504 S CALUMET AVE 43733 S GILES AVE 4015 S INDIANA AVE 5641 S PRAIRIE AVE 4314 S VERNOM AVE 5649 S LAFAYETTE AVE 631 E 45TH ST 4373 S CALUMET AVE 4739 S PRAIRIE AVE 5615 S UNION AVE 5021 S PRAIRIE AVE 5021 S PRAIRIE AVE 5031 S PRAIRIE AVE 5032 S CALUMET AVE 5033 S PRAIRIE AVE 5045 S CALUMET AVE 5045 S CALUMET AVE 5616 S LA SALLE ST 5633 S PERRY AVE 5219 S CALUMET AVE 4407 S CALUMET AVE 4400 S VINCENNES AVE 4839 S PRARIRIE AVE | Owned by City | RM-5 RM-5 RM-5 RM-5 RM-5 RM-5 RM-5 RM-5 | 3 DOUGLAS 3 GRAND BOULEVARD 3 DOUGLAS 3 ENGLEWOOD 3 WASHINGTON PARK 3 FULLER PARK 3 GRAND BOULEVARD 3 GRAND BOULEVARD 4 FULLER PARK 5 FULLER PARK 5 FULLER PARK 6 FULLER PARK 6 FULLER PARK 7 FULLER PARK 7 FULLER PARK 8 WASHINGTON PARK 9 GRAND BOULEVARD 9 WASHINGTON PARK 9 GRAND BOULEVARD 10 WASHINGTON PARK 10 GRAND BOULEVARD 11 GRAND BOULEVARD 12 GRAND BOULEVARD 13 GRAND BOULEVARD 14 GRAND BOULEVARD 15 GRAND BOULEVARD 16 GRAND BOULEVARD 17 GRAND BOULEVARD 17 GRAND BOULEVARD 18 GRAND BOULEVARD 19 GRAND BOULEVARD 19 GRAND BOULEVARD 19 GRAND BOULEVARD 20 GRAND BOULEVARD 3 GRAND BOULEVARD 3 GRAND BOULEVARD 4 GRAND BOULEVARD 5 GRAND BOULEVARD 5 GRAND BOULEVARD 6 GRAND BOULEVARD 7 GRAND BOULEVARD | Partially Verified - | - |
| 20-09-212-031-0000 17:34-318-012-0000 17:34-318-012-0000 20-03-422-022-0000 17:34-322-042-0000 20-16-200-036-0000 20-09-201-023-0000 20-09-201-023-0000 20-09-211-049-0000 20-09-212-032-0000 20-09-211-049-0000 20-10-301-046-0000 20-10-301-046-0000 20-03-3109-0000 20-10-312-0000 20-03-3109-0000 20-10-312-0000 20-10-312-0000 20-10-3109-0000 20-10-3109-0000 20-10-3109-0000 20-10-3109-0000 20-10-3109-0000 20-10-3109-0000 20-10-3109-0000 20-10-3109-0000 20-3109-0000 20-3109-0000 20-3109-0000 20-3109-0000 20-3109-0000 20-3109-0000 20-3109-0000 20-3109-0000 20-3109-0000 20-3109-0000 20-3109-0000 20-3109-0000 20-3109-0000 20-3109-0000 20-3109-0000 20-3109-0000 20-3109-0000 20-3109-0000 20-3109-0000 20-3109-0000 20-3109-0000 20-3109-0000 20-311-004-0000 20-311-004-0000 20-311-004-0000 20-33-109-016-0000 20-33-109-016-0000 20-33-109-016-0000 20-33-109-016-0000 | 3729 S GILES AVE 4640 S VINCENNES AVE 4640 S VINCENNES AVE 4640 S VINCENNES AVE 5560 S SHIELDS AVE 5135 S CALUMET AVE 4742 S PRINCETON AVE 4317 S CALUMET AVE 3928 S INDIANA AVE 319 W 51ST PL 4953 S PRINCETON AVE 4950 S PRINCETON AVE 4950 S PRINCETON AVE 4502 S CALUMET AVE 4502 S CALUMET AVE 4502 S CALUMET AVE 4503 S CALUMET AVE 4503 S CALUMET AVE 4503 S CALUMET AVE 4314 S VERNON AVE 5341 S PRAIRIE AVE 4314 S VERNON AVE 5609 S LAFAVETTE AVE 631 E 45TH ST 4837 S CALUMET AVE 4739 S PRAIRIE AVE 4739 S PRAIRIE AVE 4739 S PRAIRIE AVE 4739 S PRAIRIE AVE 5255 S UNION AVE 5221 S UNION AVE 5221 S UNION AVE 5231 S UNION AVE 5253 S PERRY AVE 5253 S PERRY AVE 5253 S PERRY AVE 5253 S PRAIRIE AVE 4407 S CALUMET AVE | Owned by City | RM-5 RM-5 RM-5 RS-3 RM-5 RS-3 RM-5 RS-3 RS-3 RS-3 RS-3 RS-3 RM-5 RM-5 RM-5 RM-5 RM-5 RM-5 RM-5 RM-5 | 3 DOUGLAS 3 GRAND BOULEVARD 3 DOUGLAS 3 ENGLEWOOD 3 WASHINGTON PARK 3 GRAND BOULEVARD 3 GRAND BOULEVARD 3 GRAND BOULEVARD 3 FULLER PARK 3 GRAND BOULEVARD 3 GRAND BOULEVARD 4 GRAND BOULEVARD 5 GRAND BOULEVARD 5 GRAND BOULEVARD 6 GRAND BOULEVARD 7 GRAND BOULEVARD 7 GRAND BOULEVARD 8 GRAND BOULEVARD 9 GRAND BOULEVARD 9 GRAND BOULEVARD 1 GRAND BOULEVARD 1 GRAND BOULEVARD 1 GRAND BOULEVARD 2 GRAND BOULEVARD 3 GRAND BOULEVARD 4 GRAND BOULEVARD 5 GRAND BOULEVARD 6 GRAND BOULEVARD 7 GRAND BOULEVARD 7 GRAND BOULEVARD 8 GRAND BOULEVARD 9 GRAND BOULEVARD | Partially Verified - | - |

| 20-16-204-044-0000 20-04-414-008-0000 20-10-310-039-0000 | | | | | | | |
|------------------------------------------------------------------------------------------------------------------------------------------------------------------------------------------------------------------------------------------------------------------------------------------------------------------------------------------------------------------------------------------------------------------------------------------------------------------------------------------------------------------------------------------------------------------------------------------------------------------------------------------------------------------------------------------------------------------------------------------------------------------------------------------------------------------------------------------------------------------------------------------------------------------------------------------------------------------------------------------------------------------------------------------------------------------------------------------------------------------------------------------------------------------------------------------------------------------------------------------------------------|--------------------------------------------------------------------------------------------------------------------------------------------------------------------------------------------------------------------------------------------------------------------------------------------------------------------------------------------------------------------------------------------------------------------------------------------------------------------------------------------------------------------------------------------------------------------------------------------------------------------------------------------------------------------------------------------------------------------------------------------------------------------------------------------------------------------------------------------------------------------------------------------------------------------------------------------------------------------------------------------------------------------------------------------------------------------------------------------------------------------------------------------------------------------------------------------------------------------------------------------------------------------------------------------------------------------------------------------------------------------------------------------------------------------------------------------------------------------------------------------------------------------------------------------------------------------------------------------------------------------------------------------------------------------------------------------------------------------------------------------------------------------------------------------------------------------------------------------------------------------------------------------------------------------------------------------------------------------------------------------------------------------------------------------------------------------------------------------------------------------------------|-------------------------------------------------------------------------------------------------------------------------------------------------------------------------------------------------------------------------------------------------------------------------------------------------------------------------------------------------------------------------------------------------------------------------------------------------------------------------------------------------------------------------------------------------------------------------------------------------------------------------------------------------------------------------------------------------------------------------------------------------------------------------------------------------------------------------------------------------------------------------------------------------------------------------------------------------------------------------------------------------------------------------------------------------------------------------------------------------------------------------------------------------------------------------------|--------------------------------------|-------------------------------------------------------------------------------------------------------------------------------------------------------------------------------------------------------------------------------------------|--------------------------------------------------------------------------------------------------------------------------------------------------------------------------------------------------------------------------------------------------------------------------------------------------------------------------------------------------------------------------------------------------------------------------------------------------------------------------------------------------------------------------------------------------------------------------------------------------------------------------------------------------------------------------------------------------------------------------------------------------------------------------------------------------------------------------------------------------------------------------------------------------------------------------------------------------------------------------------------------------------------------------------------------------------------------------------------------------------------------------------------------------------------------------------------------------------------------------------------------------------------------------------------------------------------------------------------------------------------------------------------------------------------------------------------------------------------------------------------------------------------------------------------------------------------------------------------------------------------------------------------------------------------------------------------------------------------------------------------------------------------------------------------------------------------------------------------------------------------------------------------------------------------------------------------------------------------------------------------------------------------------------------------------------------------------------------------------------------------------------------|------------------------------------------------------------------------------------------------------------------------------------------------------------------------------------------------------------------------------------------------------------------------------------------------------------------------------------------------------------------------------------------------------------------------------------------------------------------------------------------------------------------------------------------------------------------------------------------------------------------------------------------------------------------------------------------------------------------------------------------|-----------------------------------------------|
| | 5550 S LA SALLE ST | , , | - | RS-3 | 3 ENGLEWOOD | Unverified | - |
| 20-10-310-033-0000 | 4447 S STEWART AVE 5332 S INDIANA AVE | Owned by City Owned by City | - | RS-3 RM-5 | 3 FULLER PARK 3 WASHINGTON PARK | Partially Verified Partially Verified | - |
| 20-09-310-037-0000 | 5232 S LOWE AVE | | - | RS-3 | 3 NEW CITY | Unverified | |
| 20-09-414-034-0000 | 5408 S SHIELDS AVE | | _ | RS-3 | 3 FULLER PARK | Unverified | - |
| 20-04-415-013-0000 | 4461 S SHIELDS AVE | | - | RS-3 | 3 FULLER PARK | Unverified | - |
| 20-03-322-019-0000 | 4618 S CALUMET AVE | Owned by City | - | RM-5 | 3 GRAND BOULEVARD | Partially Verified | |
| 17-27-108-003-0000 | 2315 S STATE ST | Owned by City | - | DX-3 | 3 NEAR SOUTH SIDE | Partially Verified | |
| 20-03-119-011-0000 | 4247 S WABASH AVE | Owned by City | - | B3-2 | 3 GRAND BOULEVARD | Partially Verified | |
| 20-10-306-035-0000 | 5206 S DR MARTIN LUTHER KING JR DR | Owned by City | - | RM-5 | 3 WASHINGTON PARK | Partially Verified | - |
| 20-10-301-025-0000 | 5221 S WABASH AVE | Owned by City | - | RT-4 | 3 WASHINGTON PARK | Partially Verified | - |
| 20-10-114-009-0000 | 4933 S MICHIGAN AVE | Owned by City | - | RM-5 | 3 GRAND BOULEVARD | Partially Verified | - |
| 20-09-318-011-0000 | 5325 S UNION AVE | Owned by City | - | RS-3 | 3 NEW CITY | Unverified | |
| 20-04-402-018-0000 | 4318 S WELLS ST | | - | RS-3 | 3 FULLER PARK | Partially Verified | |
| 20-10-111-002-0000 | 4809 S CALUMET AVE | Owned by City | - | RM-5 | 3 GRAND BOULEVARD | Partially Verified | |
| 17-34-313-016-0000 | 3724 S WABASH AVE | Owned by City | - | RM-5 | 3 DOUGLAS | Partially Verified | - |
| 20-09-416-030-0000 | 5423 S SHIELDS AVE | Owned by City | - | RS-3 | 3 FULLER PARK | Partially Verified | - |
| 20-09-417-070-0000 | 5434 S WELLS ST | | - | RS-3 | 3 FULLER PARK | Partially Verified | - |
| 20-09-400-020-0000 | 5118 S PRINCETON AVE | Owned by City | - | RS-3 | 3 FULLER PARK | Unverified | - |
| 20-03-303-015-0000 20-09-422-064-0000 | 231 E 43RD ST 5400 S DEARBORN ST | Owned by City Owned by City | - | B3-3 RT-4 | 3 GRAND BOULEVARD 3 WASHINGTON PARK | Partially Verified Partially Verified | - |
| 20-09-310-010-0000 | 5223 S UNION AVE | | - | RS-3 | 3 NEW CITY | Unverified | |
| 20-09-416-065-0000 | 5418 S PRINCETON AVE | Owned by City | _ | RS-3 | 3 FULLER PARK | Unverified | |
| 20-09-319-018-0000 | 5345 S LOWE AVE | Owned by City | _ | RS-3 | 3 NEW CITY | Partially Verified | _ |
| 20-03-207-020-0000 | 3969 S VINCENNES AVE | Owned by City | | RT-4 | 4 GRAND BOULEVARD | Unverified | _ |
| 20-03-405-037-0000 | 714 E 44TH ST | Owned by City | - | RT-4 | 4 GRAND BOULEVARD | Unverified | _ |
| 20-03-405-040-0000 | 724 E 44TH ST | | - | RT-4 | 4 GRAND BOULEVARD | Unverified | |
| 20-03-427-029-0000 | 4638 S EVANS AVE | Owned by City | - | RT-4 | 4 GRAND BOULEVARD | Unverified | |
| 20-03-201-058-0000 | 3907 S VINCENNES AVE | Owned by City | - | B3-3 | 4 GRAND BOULEVARD | Unverified | |
| 20-03-201-063-0000 | 3925 S VINCENNES AVE | Owned by City | - | RM-5 | 4 GRAND BOULEVARD | Unverified | - |
| 20-03-201-065-0000 | 3929 S VINCENNES AVE | Owned by City | - | RM-5 | 4 GRAND BOULEVARD | Unverified | - |
| 20-03-420-007-0000 | 4523 S EVANS AVE | Owned by City | - | RT-4 | 4 GRAND BOULEVARD | Unverified | - |
| 20-03-420-025-0000 | 4516 S COTTAGE GROVE AVE | Owned by City | - | B1-5 | 4 GRAND BOULEVARD | Unverified | |
| 20-03-420-006-0000 | 4521 S EVANS AVE | | - | RT-4 | 4 GRAND BOULEVARD | Verified | 11/10/1997 - |
| 20-03-202-005-0000 | 718 E PERSHING RD | | - | PD 840 | 4 OAKLAND | Partially Verified | |
| 17-35-103-004-0000 | 858 E OAKWOOD BLVD | Owned by City | - | RM-5 | 4 OAKLAND | Partially Verified | - |
| 20-02-103-004-0000 | 3936 S ELLIS AVE | Owned by City | - | RM-5 | 4 OAKLAND | Unverified | - |
| 20-02-103-018-0000 | 855 E OAKWOOD BLVD | Owned by City | - | RM-5 | 4 OAKLAND | Unverified | - |
| 20-16-207-017-0000 | 4836 S CHAMPLAIN AVE 857 E OAKWOOD BLVD | | - | RM-5 | 4 GRAND BOULEVARD | Unverified | - |
| 20-02-103-037-0000 | | | - | RM-5 | 4 OAKLAND 4 OAKLAND | Unverified Unverified | - |
| 20-02-103-042-0000 | 863 E OAKWOOD BLVD | Owned by City | - | B3-3 | | Verified | 9/27/1990 - |
| 20-02-121-012-0000 17-35-103-008-0000 | 1000 E 43RD ST 866 E OAKWOOD BLVD | Owned by City | - | B3-3 RM-5 | 4 OAKLAND 4 OAKLAND | Unverified | 9/27/1990 - |
| 17-35-103-008-0000 | 3906 S LAKE PARK AVE | Owned by City Owned by City | _ | RM-5 | 4 OAKLAND | Unverified | |
| 20-02-300-008-0000 | 4323 S COTTAGE GROVE AVE | Owned by City | _ | B1-1 | 4 KENWOOD | Unverified | |
| 20-02-300-021-0000 | 827 E 43RD ST | Owned by City | _ | B3-3 | 4 KENWOOD | Unverified | _ |
| 17-35-104-006-0000 | 3849 S LAKE PARK AVE | | | RM-5 | 4 OAKLAND | Unverified | _ |
| 20-03-217-016-0000 | 537 E BOWEN AVE | | - | RT-4 | 4 GRAND BOULEVARD | Unverified | _ |
| 20-02-102-012-0000 | 3983 S DREXEL BLVD | Owned by City | - | RM-5 | 4 OAKLAND | Unverified | |
| 20-03-211-001-0000 | 4015 S LANGLEY AVE | Owned by City | - | RT-4 | 4 GRAND BOULEVARD | Unverified | |
| 17-34-410-044-0000 | 762 E 37TH ST | Owned by City | - | RM-5 | 4 OAKLAND | Unverified | |
| 20-03-223-025-0000 | 536 E 43RD ST | Owned by City | - | RT-4 | 4 GRAND BOULEVARD | Unverified | - |
| 20-10-217-041-0000 | 510 E 50TH ST | Owned by City | - | RM-5 | 4 GRAND BOULEVARD | Verified | 9/15/1976 - |
| 20-10-226-039-0000 | 730 E 50TH PL | | - | RM-5 | 4 GRAND BOULEVARD | Unverified | - |
| 20-10-211-008-0000 | 4825 S ST LAWRENCE AVE | Owned by City | - | RM-5 | 4 GRAND BOULEVARD | Unverified | - |
| 20-10-214-006-0000 | 4812 S COTTAGE GROVE AVE | | - | C2-3 | 4 GRAND BOULEVARD | Unverified | |
| 20-03-426-036-0000 | 640 E 47TH ST | Owned by City | - | B1-1 | 4 GRAND BOULEVARD | Verified | 5/18/1999 - |
| 20-03-217-005-0000 | 515 E BOWEN AVE | Owned by City | - | RT-4 | 4 GRAND BOULEVARD | Unverified | - |
| 20-03-426-026-0000 | 4624 S LANGLEY AVE | Owned by City | - | RT-4 | 4 GRAND BOULEVARD | Unverified | - |
| 20-03-419-030-0000 20-03-225-041-0000 | 4547 S CHAMPLAIN AVE | O Willed by City | - | RT-4 | 4 GRAND BOULEVARD 4 GRAND BOULEVARD | Unverified | - |
| 20-03-226-055-0000 | 4240 S LANGLEY AVE | Owned by City | - | RT-4 | | Unverified | |
| 20-03-220-033-0000 | | Owned by City | | | | Unverified | - |
| | 702 E 43RD ST | Owned by City | - | RT-4 | 4 GRAND BOULEVARD | Unverified | |
| 20-03-227-032-0000 | 4232 S COTTAGE GROVE AVE | Owned by City | - | C1-3 | 4 GRAND BOULEVARD 4 GRAND BOULEVARD | Unverified | |
| 20-03-227-032-0000 20-03-420-037-0000 | 4232 S COTTAGE GROVE AVE 4553 S EVANS AVE | Owned by City Owned by City | - - - | C1-3 RT-4 | 4 GRAND BOULEVARD 4 GRAND BOULEVARD 4 GRAND BOULEVARD | Unverified Unverified | |
| 20-03-227-032-0000 20-03-420-037-0000 17-35-101-030-0000 | 4232 S COTTAGE GROVE AVE 4553 S EVANS AVE 3753 S ELLIS AVE | Owned by City Owned by City Owned by City | - - - | C1-3 | 4 GRAND BOULEVARD 4 GRAND BOULEVARD 4 GRAND BOULEVARD 4 OAKLAND | Unverified Unverified Verified | 2/28/1978 - 3/10/1978 - |
| 20-03-227-032-0000 20-03-420-037-0000 17-35-101-030-0000 20-03-214-030-0000 | 4232 S COTTAGE GROVE AVE 4553 S EVANS AVE | Owned by City Owned by City Owned by City Owned by City | - - - - | C1-3 RT-4 RM-5 RT-4 | 4 GRAND BOULEVARD 4 GRAND BOULEVARD 4 GRAND BOULEVARD 4 OAKLAND 4 GRAND BOULEVARD | Unverified Unverified Verified Verified | 3/10/1978 - |
| 20-03-227-032-0000 20-03-420-037-0000 17-35-101-030-0000 | 4232 S COTTAGE GROVE AVE 4553 S EVANS AVE 3753 S ELLIS AVE 610 E BOWEN AVE | Owned by City Owned by City Owned by City Owned by City Owned by City | - - - - | C1-3 RT-4 RM-5 | 4 GRAND BOULEVARD 4 GRAND BOULEVARD 4 GRAND BOULEVARD 4 OAKLAND | Unverified Unverified Verified Verified Partially Verified | |
| 20-03-227-032-0000 20-03-420-037-0000 17-35-101-030-0000 20-03-214-030-0000 17-16-241-026-0000 | 4232 S COTTAGE GROVE AVE 4553 S EVANS AVE 3753 S ELLIS AVE 610 E BOWEN AVE 415 S FINANCIAL PL | Owned by City Owned by City Owned by City Owned by City Owned by City | - - - - - | C1-3 RT-4 RM-5 RT-4 DC-16 | 4 GRAND BOULEVARD 4 GRAND BOULEVARD 4 GRAND BOULEVARD 4 OAKLAND 4 GRAND BOULEVARD 4 LOOP | Unverified Unverified Verified Verified | 3/10/1978 - 2/11/1951 - |
| 20-03-227-032-0000 20-03-420-037-0000 17-35-101-030-0000 20-03-214-030-0000 17-16-241-026-0000 17-35-102-034-0000 | 4232 S COTTAGE GROVE AVE 4553 S EVANS AVE 3753 S ELLIS AVE 610 E BOWEN AVE 415 S FINANCIAL PL 914 E 38TH ST | Owned by City | - - - - - - | C1-3 RT-4 RM-5 RT-4 DC-16 RM-5 | 4 GRAND BOULEVARD 4 GRAND BOULEVARD 4 GRAND BOULEVARD 4 OAKLAND 4 GRAND BOULEVARD 4 LOOP 4 OAKLAND | Unverified Unverified Verified Verified Partially Verified Partially Verified | 3/10/1978 - 2/11/1951 - |
| 20-03-227-032-0000 20-03-420-037-0000 17-35-101-030-0000 20-03-214-030-0000 17-16-241-026-0000 17-35-102-034-0000 20-03-218-035-0000 | 4232 S COTTAGE GROVE AVE 4553 5 EVANS AVE 3753 S ELIIS AVE 610 E BOWEN AVE 415 S FINANCIAL PL 914 E 38TH ST 614 E 42ND ST | Owned by City | - - - - - - - - | C1-3 RT-4 RM-5 RT-4 DC-16 RM-5 RT-4 | 4 GRAND BOULEVARD 4 GRAND BOULEVARD 4 GRAND BOULEVARD 4 OAKLAND 4 GRAND BOULEVARD 4 LOOP 4 OAKLAND 4 GRAND BOULEVARD 4 GRAND BOULEVARD | Unverified Unverified Verified Verified Partially Verified Partially Verified Verified Unverified Unverified | 3/10/1978 - 2/11/1951 - |
| 20-03-227-032-0000 20-03-420-037-0000 17-35-101-030-0000 17-16-241-026-0000 17-35-102-034-0000 20-03-218-035-0000 17-16-235-022-0000 20-02-103-006-00000 20-02-300-010-0000 | 4232 S COTTAGE GROVE AVE 4553 S EVANS AVE 3753 S ELIIS AVE 610 E BOWEN AVE 415 S FINANCIAL PL 914 E 38TH 5T 614 E 42ND ST 12 W VAN BUREN ST 3941 S ELIIS AVE 4331 S COTTAGE GROVE AVE | Owned by City Owned by City | - | C1-3 RT-4 RM-5 RT-4 DC-16 RM-5 RT-4 DX-16 RM-5 B1-1 | 4 GRAND BOULEVARD 4 GRAND BOULEVARD 4 GRAND BOULEVARD 4 OAKLAND 4 GRAND BOULEVARD 4 LOOP 4 OAKLAND 4 GRAND BOULEVARD 4 LOOP 4 LOOP 4 OAKLAND 4 KENWOOD | Unverified Unverified Verified Verified Partially Verified Partially Verified Verified Unverified Unverified Unverified Unverified | 3/10/1978 - 2/11/1951 - |
| 20-03-227-032-0000 20-03-420-037-0000 17-35-101-030-0000 17-16-241-026-0000 17-35-102-034-0000 20-03-218-035-0000 17-16-235-022-0000 20-02-103-006-00000 20-02-300-010-00000 17-35-104-011-00000 | 4232 S COTTAGE GROVE AVE 4553 S EVANS AVE 3753 S ELLIS AVE 610 E BOWEN AVE 415 S FINANCIAL PL 914 E 38TH ST 12 W VAN BUREN ST 12 W VAN BUREN ST 3941 S ELLIS AVE 4331 S COTTAGE GROVE AVE 3865 S LAKE PARK AVE | Owned by City Owned by City | - - | C1-3 RT-4 RM-5 RT-4 DC-16 RM-5 RT-4 DX-16 RM-5 B1-1 POS-2 | 4 GRAND BOULEVARD 4 GRAND BOULEVARD 4 GRAND BOULEVARD 4 OAKLAND 4 GRAND BOULEVARD 4 LOOP 4 OAKLAND 4 GRAND BOULEVARD 4 LOOP 4 OAKLAND 4 KENWOOD 4 OAKLAND 4 KENWOOD 4 OAKLAND | Unverified Unverified Verified Verified Partially Verified Partially Verified Verified Unverified Unverified Unverified Unverified Unverified Unverified | 3/10/1978 - 2/11/1951 - |
| 20-03-227-032-0000 20-03-420-037-0000 17-35-101-030-0000 20-03-214-030-0000 17-16-241-026-0000 17-35-102-034-0000 20-03-218-035-0000 17-16-235-022-0000 20-02-103-006-0000 20-02-300-010-0000 17-35-104-0110-0000 20-03-06-023-0000 | 4232 S COTTAGE GROVE AVE 4553 S EVANS AVE 5153 S EVANS AVE 610 E BOWEN AVE 610 E BOWEN AVE 415 S FINANCIAL PL 914 E 38TH ST 614 E 42ND ST 12 W VAN BUREN ST 3941 S ELLIS AVE 4331 S COTTAGE GROVE AVE 3365 S LAKE PARK AVE 736 E 44TH ST | Owned by City Owned by City | - - | C1-3 RT-4 RM-5 RT-4 DC-16 RM-5 RT-4 DX-16 RM-5 B1-1 POS-2 RT-4 | 4 GRAND BOULEVARD 4 GRAND BOULEVARD 4 GRAND BOULEVARD 4 OAKLAND 4 GRAND BOULEVARD 4 LOOP 4 OAKLAND 4 GRAND BOULEVARD 4 LOOP 4 LOOP 4 OAKLAND 4 KENWOOD 4 OAKLAND 4 GRAND BOULEVARD 4 OAKLAND 6 GRAND BOULEVARD 6 GRAND BOULEVARD | Unverified Unverified Verified Verified Partially Verified Partially Verified Verified Unverified Unverified Unverified Unverified Unverified Unverified Unverified Unverified | 3/10/1978 - 2/11/1951 - |
| 20-03-227-032-0000 20-03-420-037-0000 17-35-101-030-0000 17-16-241-026-0000 17-35-102-034-0000 17-16-235-022-0000 20-03-218-035-0000 17-16-235-022-0000 20-02-103-006-0000 20-02-103-104-010-0000 17-35-104-010-0000 20-03-000 | 4232 S COTTAGE GROVE AVE 4553 S EVANS AVE 3753 S ELLIS AVE 610 E BOWEN AVE 415 S FINANCIAL PL 914 E 38TH 5T 614 E 42ND ST 12 W VAN BUREN ST 3941 S ELLIS AVE 4331 S COTTAGE GROVE AVE 3865 S LAKE PARK AVE 736 E 44TH ST 4462 S BERKELEY AVE | Owned by City | - - | C1-3 RT-4 RM-5 RT-4 DC-16 RM-5 RT-4 DX-16 RM-5 B1-1 POS-2 RT-4 | 4 GRAND BOULEVARD 4 GRAND BOULEVARD 4 GRAND BOULEVARD 4 OAKLAND 4 GRAND BOULEVARD 4 LOOP 4 OAKLAND 4 GRAND BOULEVARD 4 LOOP 4 OAKLAND 4 KENWOOD 4 OAKLAND 4 KENWOOD 4 GRAND BOULEVARD 4 KENWOOD 4 GRAND BOULEVARD 4 KENWOOD | Unverified Unverified Verified Verified Partially Verified Verified Unverified | 3/10/1978 - 2/11/1951 - |
| 20-03-227-032-0000 20-03-420-037-0000 17-35-101-030-0000 17-16-241-026-0000 17-35-102-034-0000 20-03-218-035-0000 17-16-235-022-0000 20-02-103-006-0000 20-03-218-035-0000 17-35-104-010-0000 20-03-406-023-0000 20-03-406-023-0000 20-03-406-025-0000 20-03-406-026-0000 | 4232 S COTTAGE GROVE AVE 4553 S EVANS AVE 3753 S ELLIS AVE 610 E BOWEN AVE 415 S FINANCIAL PL 914 E 38TH ST 12 W VAN BUREN ST 3941 S ELLIS AVE 4331 S COTTAGE GROVE AVE 3865 S LAKE PARK AVE 736 E 44TH ST | Owned by City | - - - - - | C1-3 RT-4 RM-5 RT-4 DC-16 RM-5 RT-4 DX-16 RM-5 B1-1 POS-2 RT-4 RT-4 RT-4 | 4 GRAND BOULEVARD 4 GRAND BOULEVARD 4 GRAND BOULEVARD 4 OAKLAND 4 GRAND BOULEVARD 4 LOOP 4 OAKLAND 4 GRAND BOULEVARD 4 LOOP 4 OAKLAND 4 KENWOOD 4 OAKLAND 4 GRAND BOULEVARD 4 GRAND BOULEVARD 4 GRAND BOULEVARD 4 GRAND BOULEVARD 4 KENWOOD 4 GRAND BOULEVARD 4 GRAND BOULEVARD | Unverified Unverified Verified Verified Partially Verified Partially Verified Verified Unverified | 3/10/1978 - 2/11/1951 - |
| 20-03-227-032-0000 20-03-220-037-0000 17-35-101-030-0000 20-03-214-030-0000 17-16-241-026-0000 17-36-102-034-0000 20-03-218-035-0000 17-16-235-022-0000 20-02-103-006-0000 20-02-300-010-0000 20-03-010-0000 20-03-040-032-0000 20-03-406-032-0000 20-03-406-032-0000 20-03-19-035-0000 | 4232 S COTTAGE GROVE AVE 4553 S EVANS AVE 5153 S EVANS AVE 610 E BOWEN AVE 610 E BOWEN AVE 415 S FINANCIAL PL 914 E 38TH ST 614 E 42ND ST 12 W VAN BUREN ST 3941 S ELLIS AVE 4331 S COTTAGE GROVE AVE 3365 S LAKE PARK AVE 736 E 44TH ST 4462 S BERKELEY AVE 744 E 44TH ST 724 E 42ND ST | Owned by City | - - | C1-3 RT-4 RM-5 RT-4 DC-16 RM-5 RT-4 DX-16 RM-5 B1-1 POS-2 RT-4 RT-4 RT-4 | 4 GRAND BOULEVARD 4 GRAND BOULEVARD 4 GRAND BOULEVARD 4 OAKLAND 4 GRAND BOULEVARD 4 LOOP 4 OAKLAND 4 GRAND BOULEVARD 4 LOOP 4 OAKLAND 4 KENWOOD 4 OAKLAND 4 GRAND BOULEVARD | Unverified Unverified Verified Verified Partially Verified Partially Verified Verified Unverified | 3/10/1978 - 2/11/1951 - |
| 20-03-227-032-0000 20-03-420-037-0000 17-35-101-030-0000 20-03-214-030-0000 17-16-241-026-0000 17-35-102-034-0000 17-16-235-022-0000 20-02-103-006-0000 20-02-103-006-0000 20-02-300-010-0000 17-35-104-010-0000 20-03-406-028-0000 20-03-406-026-0000 20-03-406-026-0000 20-03-310-010-0000 17-35-101-016-0000 | 4232 S COTTAGE GROVE AVE 4553 S EVANS AVE 3753 S ELLIS AVE 610 E BOWEN AVE 415 S FINANCIAL PL 914 E 38TH ST 614 E 42ND ST 12 W VAN BUREN ST 3941 S ELLIS AVE 4331 S COTTAGE GROVE AVE 3865 S LAKE PARK AVE 736 E 44TH ST 4462 S BERKELEY AVE 744 E 44TH ST 724 E 42ND ST 3723 S ELLIS AVE | Owned by City | - - - - - | C1-3 RT-4 RM-5 RT-4 DC-16 RM-5 RT-4 DX-16 RM-5 B1-1 POS-2 RT-4 RT-4 RT-4 RT-4 RT-4 RM-5 | 4 GRAND BOULEVARD 4 GRAND BOULEVARD 4 GRAND BOULEVARD 4 OAKLAND 4 GRAND BOULEVARD 4 OAKLAND 4 GRAND BOULEVARD 4 LOOP 4 OAKLAND 4 KENWOOD 4 OAKLAND 4 KENWOOD 4 GRAND BOULEVARD 4 KENWOOD 4 GRAND BOULEVARD | Unverified Unverified Verified Verified Partially Verified Verified Unverified | 3/10/1978 - 2/11/1951 - |
| 20-03-227-032-0000 20-03-420-037-0000 17-35-101-030-0000 17-16-241-026-0000 17-16-241-026-0000 17-16-235-022-0000 20-03-218-035-0000 17-16-235-022-0000 20-02-300-010-0000 20-03-3104-010-0000 20-03-406-023-0000 20-03-406-023-0000 20-03-219-035-0000 20-03-219-035-0000 17-35-101-106-0000 17-35-101-106-0000 | 4232 S COTTAGE GROVE AVE 4553 S EVANS AVE 3753 S ELLIS AVE 610 E BOWEN AVE 415 S FINANCIAL PL 914 E 38TH ST 12 W VAN BUREN ST 3941 S ELLIS AVE 4331 S COTTAGE GROVE AVE 3865 S LAKE PARK AVE 736 E 44TH ST 724 E 44TH ST 724 E 42ND ST 3723 S ELLIS AVE 3757 S ELLIS AVE | Owned by City | - - - - - - - - | C1-3 RT-4 RM-5 RT-4 DC-16 RM-5 RT-4 DC-16 RM-5 B1-1 POS-2 RT-4 RT-4 RT-4 RT-4 RT-4 RT-4 RT-5 RM-5 RM-5 | 4 GRAND BOULEVARD 4 GRAND BOULEVARD 4 OAKLAND 4 OAKLAND 6 GRAND BOULEVARD 4 CARND BOULEVARD 4 CARND BOULEVARD 4 GRAND BOULEVARD 4 LOOP 4 OAKLAND 4 KENWOOD 4 OAKLAND 4 KENWOOD 4 CRAND BOULEVARD 4 KENWOOD 4 GRAND BOULEVARD 4 KENWOOD 4 GRAND BOULEVARD 4 GRAND BOULEVARD 4 GRAND BOULEVARD 4 GRAND BOULEVARD 4 OAKLAND 4 OAKLAND | Unverified Unverified Verified Verified Partially Verified Partially Verified Verified Unverified | 3/10/1978 - 2/11/1951 - |
| 20-03-227-032-0000 20-03-220-032-0000 17-35-101-030-0000 17-16-241-026-0000 17-16-241-026-0000 17-16-235-022-0000 20-03-218-035-0000 17-16-235-022-0000 20-02-103-006-0000 20-02-300-010-0000 20-02-307-065-0000 20-02-307-065-0000 20-03-219-035-0000 17-35-101-0116-0000 17-35-101-0116-0000 17-35-101-0116-0000 17-35-101-0116-0000 17-35-101-0116-0000 17-35-101-0116-0000 17-35-101-0116-0000 17-35-101-0116-0000 | 4232 S COTTAGE GROVE AVE 4553 S EVANS AVE 3753 S ELUS AVE 610 E BOWEN AVE 415 S FINANCIAL PL 914 E 38TH ST 614 E 42ND ST 12 W VAN BUREN ST 3941 S ELUS AVE 4331 S COTTAGE GROVE AVE 3365 S LAKE PARK AVE 736 E 44TH ST 744 E 44TH ST 744 E 44TH ST 774 E 42ND ST 3723 S ELUS AVE 3755 S ELUS AVE 3756 S LAKE PARK AVE | Owned by City | - - - - - | C1-3 RT-4 RM-5 RM-5 RT-4 DC-16 RM-5 RT-4 DX-16 RM-5 B1-1 POS-2 RT-4 RT-4 RT-4 RT-4 RT-4 RM-5 RM-5 RM-5 RM-5 | 4 GRAND BOULEVARD 4 GRAND BOULEVARD 4 GRAND BOULEVARD 4 OAKLAND 4 GRAND BOULEVARD 4 OAKLAND 4 GRAND BOULEVARD 4 LOOP 4 OAKLAND 4 CAND 4 OAKLAND 4 GRAND BOULEVARD 4 OAKLAND 4 OAKLAND 4 OAKLAND 4 OAKLAND 4 OAKLAND | Unverified Unverified Verified Verified Verified Partially Verified Verified Unverified | 3/10/1978 - 2/11/1951 - |
| 20-03-227-032-0000 20-03-420-037-0000 17-35-101-030-0000 20-03-214-030-0000 17-16-241-026-0000 17-35-102-034-0000 17-16-235-022-0000 20-03-218-035-0000 17-35-104-010-0000 17-35-104-010-0000 20-03-406-028-0000 20-03-406-026-0000 20-03-406-026-0000 21-35-101-013-0000 17-35-101-016-0000 17-35-101-013-10000 17-35-101-013-0000 20-11-101-013-0000 | 4232 S COTTAGE GROVE AVE 4553 S EVANS AVE 3753 S ELLIS AVE 610 E BOWEN AVE 415 S FINANCIAL PL 914 E 38TH ST 614 E 42ND ST 12 W VAN BUREN ST 3941 S ELLIS AVE 4331 S COTTAGE GROVE AVE 3865 S LAKE PARK AVE 736 E 44TH ST 4462 S BERKELEY AVE 744 E 42TH ST 724 E 42ND ST 3753 E LLIS AVE 3757 S ELLIS AVE 3757 S ELLIS AVE 3756 S LAKE PARK AVE 4734 S INGLESIDE AVE | Owned by City | - - - - - - - - | C1-3 RT-4 DC-16 RM-5 RT-4 DC-16 RM-5 B1-1 POS-2 RT-4 RT-4 RT-4 RT-4 RT-4 RT-4 RT-4 RT-4 | 4 GRAND BOULEVARD 4 GRAND BOULEVARD 4 GRAND BOULEVARD 4 OAKLAND 4 GRAND BOULEVARD 4 LOOP 4 OAKLAND 4 GRAND BOULEVARD 4 LOOP 4 OAKLAND 4 KENWOOD 4 OAKLAND 4 KENWOOD 4 GRAND BOULEVARD 4 KENWOOD 4 GRAND BOULEVARD 4 GRAND BOULEVARD 4 GRAND BOULEVARD 4 GRAND BOULEVARD 4 OAKLAND | Unverified Unverified Verified Verified Verified Partially Verified Verified Unverified | 3/10/1978 - 2/11/1951 - |
| 20-03-227-032-0000 20-03-420-037-0000 17-35-101-030-0000 17-16-241-026-0000 17-16-241-026-0000 17-16-235-022-0000 20-03-218-035-0000 17-16-235-022-0000 20-02-300-010-0000 20-03-306-0000 20-03-406-023-0000 20-03-406-025-0000 20-03-406-025-0000 21-35-101-016-0000 17-35-101-016-0000 17-35-101-016-0000 17-35-101-016-0000 17-35-101-016-0000 17-35-101-016-0000 17-35-101-018-0000 20-11-101-013-0000 20-11-110-113-0000 | 4232 S COTTAGE GROVE AVE 4553 S EVANS AVE 3753 S ELLIS AVE 610 E BOWEN AVE 415 S FINANCIAL PL 914 E 38TH ST 614 E 42ND ST 12 W VAN BUREN ST 3941 S ELLIS AVE 4331 S COTTAGE GROVE AVE 3865 S LAKE PARK AVE 736 E 44TH ST 724 E 42ND ST 724 E 42ND ST 724 E 42ND ST 3753 S ELLIS AVE 3756 S LAKE PARK AVE 4745 S BERKELEY AVE 744 E 42ND ST 3723 S ELLIS AVE 3756 S LAKE PARK AVE 4755 S LISE SUE 3756 S LAKE PARK AVE 4745 S INGELSIDE AVE 5031 S WOODLAWN AVE | Owned by City | - - - - - - - - | C1-3 RT-4 DC-16 RM-5 RT-4 DX-16 RM-5 B1-1 POS-2 RT-4 RT-4 RT-4 RT-4 RT-4 RT-5 RM-5 RM-5 RM-5 RM-5 RM-5 RM-5 RM-5 RM | 4 GRAND BOULEVARD 4 GRAND BOULEVARD 4 OAKLAND 4 GRAND BOULEVARD 4 OAKLAND 4 GRAND BOULEVARD 4 COAKLAND 4 GRAND BOULEVARD 4 LOOP 4 OAKLAND 4 KENWOOD 4 OAKLAND 4 KENWOOD 4 GRAND BOULEVARD 4 KENWOOD 4 GRAND BOULEVARD 4 KENWOOD 4 GRAND BOULEVARD 4 GRAND BOULEVARD 4 GRAND BOULEVARD 4 OAKLAND 4 KENWOOD 4 KENWOOD | Unverified Unverified Verified Verified Verified Partially Verified Verified Unverified | 3/10/1978 - 2/11/1951 - |
| 20-03-227-032-0000 20-03-420-037-0000 17-35-101-030-0000 20-03-214-030-0000 17-16-241-026-0000 17-35-102-034-0000 17-16-235-022-0000 20-03-218-035-0000 17-35-104-010-0000 17-35-104-010-0000 20-03-406-028-0000 20-03-406-026-0000 20-03-406-026-0000 21-35-101-013-0000 17-35-101-016-0000 17-35-101-013-10000 17-35-101-013-0000 20-11-101-013-0000 | 4232 S COTTAGE GROVE AVE 4553 S EVANS AVE 3753 S ELLIS AVE 610 E BOWEN AVE 415 S FINANCIAL PL 914 E 38TH ST 614 E 42ND ST 12 W VAN BUREN ST 3941 S ELLIS AVE 4331 S COTTAGE GROVE AVE 3865 S LAKE PARK AVE 736 E 44TH ST 4462 S BERKELEY AVE 744 E 42TH ST 724 E 42ND ST 3753 E LLIS AVE 3757 S ELLIS AVE 3757 S ELLIS AVE 3756 S LAKE PARK AVE 4734 S INGLESIDE AVE | Owned by City | - - - - - - - - | C1-3 RT-4 DC-16 RM-5 RT-4 DC-16 RM-5 B1-1 POS-2 RT-4 RT-4 RT-4 RT-4 RT-4 RT-4 RT-4 RT-4 | 4 GRAND BOULEVARD 4 GRAND BOULEVARD 4 GRAND BOULEVARD 4 OAKLAND 4 GRAND BOULEVARD 4 LOOP 4 OAKLAND 4 GRAND BOULEVARD 4 LOOP 4 OAKLAND 4 KENWOOD 4 OAKLAND 4 KENWOOD 4 GRAND BOULEVARD 4 KENWOOD 4 GRAND BOULEVARD 4 GRAND BOULEVARD 4 GRAND BOULEVARD 4 GRAND BOULEVARD 4 OAKLAND | Unverified Unverified Verified Verified Verified Partially Verified Verified Unverified | 3/10/1978 - 2/11/1951 - |
| 20-03-227-032-0000 20-03-220-037-0000 17-35-101-030-0000 20-03-214-030-0000 17-16-241-026-0000 17-36-210-034-0000 20-03-218-035-0000 17-16-235-022-0000 20-02-103-006-0000 20-02-300-010-0000 20-02-307-065-0000 20-02-307-065-0000 20-03-219-035-0000 17-35-101-011-010000 17-35-101-011-010000 17-35-101-011-010000 20-11-101-011-0000 20-11-101-011-0000 20-11-101-011-0000 | 4232 S COTTAGE GROVE AVE 4553 S EVANS AVE 4553 S EVANS AVE 5135 S EVANS AVE 610 E BOWEN AVE 415 S FINANCIAL PL 914 E 38TH ST 614 E 42ND ST 12 W VAN BUREN ST 3941 S ELLIS AVE 4331 S COTTAGE GROVE AVE 4381 S COTTAGE GROVE AVE 736 E 44TH ST 4462 S BERKELEY AVE 744 E 44TH ST 724 E 42ND ST 3723 S ELLIS AVE 3755 S ELLIS AVE 3756 S LAKE PARK AVE 4734 S INGLESIDE AVE 6031 S WOODLAWN AVE 4739 S COTTAGE GROVE AVE | Owned by City | - - - - - - - - | C1-3 RT-4 DC-16 RM-5 RT-4 DC-16 RM-5 B1-1 POS-2 RT-4 RT-4 RT-4 RT-4 RT-4 RM-5 RM-5 RM-5 RM-5 RM-5 RM-5 RM-5 RM-5 | 4 GRAND BOULEVARD 4 GRAND BOULEVARD 4 GRAND BOULEVARD 4 OAKLAND 4 GRAND BOULEVARD 4 LOOP 4 OAKLAND 4 GRAND BOULEVARD 4 LOOP 4 OAKLAND 4 KENWOOD 4 OAKLAND 4 GRAND BOULEVARD 4 OAKLAND 4 OAKLAND 4 OAKLAND 4 OAKLAND 4 OAKLAND 4 KENWOOD 4 KENWOOD 4 KENWOOD | Unverified Unverified Verified Verified Verified Partially Verified Verified Verified Unverified | 3/10/1978 - 2/11/1951 - |
| 20-03-227-032-0000 20-03-420-037-0000 17-35-101-030-0000 20-03-214-030-0000 17-16-241-026-0000 17-36-2034-0000 20-03-218-035-0000 17-16-235-022-0000 20-02-103-006-0000 20-02-300-010-0000 17-35-104-010-0000 20-03-406-026-0000 20-03-406-026-0000 20-03-406-026-0000 17-35-101-016-0000 17-35-101-019-0000 17-35-101-019-0000 17-35-101-019-0000 20-11-101-013-0000 20-11-110-017-0000 20-11-110-017-0000 20-11-110-017-0000 20-03-245-002-0000 | 4232 S COTTAGE GROVE AVE 4553 S EVANS AVE 3753 S ELLIS AVE 610 E BOWEN AVE 415 S FINANCIAL PL 914 E 38TH ST 614 E 42ND ST 12 W VAN BUREN ST 3941 S ELLIS AVE 4331 S COTTAGE GROVE AVE 43865 S LAKE PARK AVE 736 E 44TH ST 4462 S BERKELEY AVE 744 E 42TH ST 724 E 42ND ST 3753 E LLIS AVE 3757 S ELLIS AVE 3757 S ELLIS AVE 3757 S ELLIS AVE 4734 S INGLESIDE AVE 5031 S WOODLAWN AVE 4739 S COTTAGE GROVE AVE 4615 S ST LAWRENCE AVE | Owned by City | - - - - - - - - | C1-3 RT-4 DC-16 RM-5 RT-4 DX-16 RM-5 B1-1 POS-2 RT-4 RT-4 RT-4 RT-4 RT-4 RT-4 RM-5 RM-5 RM-5 RM-5 RM-5 RM-5 RM-5 RM-5 | 4 GRAND BOULEVARD 4 GRAND BOULEVARD 4 GRAND BOULEVARD 4 OAKLAND 4 GRAND BOULEVARD 4 LOOP 4 OAKLAND 4 GRAND BOULEVARD 4 LOOP 4 OAKLAND 4 CARND BOULEVARD 4 CARND BOULEVARD 4 KENWOOD 4 GRAND BOULEVARD 4 GRAND BOULEVARD 4 GRAND BOULEVARD 4 OAKLAND 4 CARND BOULEVARD 4 KENWOOD 4 GRAND BOULEVARD | Unverified Unverified Verified Verified Verified Partially Verified Verified Unverified | 3/10/1978 - 2/11/1951 - |
| 20-03-227-032-0000 20-03-220-037-0000 17-35-101-030-0000 17-16-241-026-0000 17-16-241-026-0000 17-16-241-026-0000 17-16-235-022-0000 20-03-218-035-0000 20-03-218-035-0000 20-03-00-010-0000 20-03-00-010-0000 20-03-406-023-0000 20-03-219-035-0000 20-03-219-035-0000 17-35-101-016-0000 17-35-101-016-0000 17-35-101-016-0000 17-35-101-016-0000 17-35-101-010-0000 20-11-121-217-0000 20-11-101-017-0000 20-11-100-017-0000 20-03-425-002-0000 | 4232 S COTTAGE GROVE AVE 4553 S EVANS AVE 3753 S ELLIS AVE 610 E BOWEN AVE 415 S FINANCIAL PL 914 E 38TH ST 614 E 42ND ST 12 W VAN BUREN ST 3941 S ELLIS AVE 4331 S COTTAGE GROVE AVE 43815 S LAKE PARK AVE 736 E 44TH ST 4462 S BERKELEY AVE 744 E 42TH ST 724 E 42ND ST 3753 E LLIS AVE 3757 S ELLIS AVE 3757 S ELLIS AVE 4734 S INGLESIDE AVE 5031 S WOODLAWN AVE 4739 S COTTAGE GROVE AVE 4616 S CHAMPLAIN AVE 4616 S CHAMPLAIN AVE 4616 S CHAMPLAIN AVE 4628 LANGLEY AVE 46335 S LAWENCE AVE 46335 S LAWENCE AVE 46335 S LAWENCE AVE 46335 S LAWENCE AVE 46335 S LANGLEY AVE | Owned by City | - - - - - - - - | C1-3 RT-4 DC-16 RT-4 DC-16 RT-5 RT-4 DX-16 B1-1 POS-2 RT-4 RT-4 RT-4 RT-4 RT-4 RT-4 RT-4 RT-4 | 4 GRAND BOULEVARD 4 GRAND BOULEVARD 4 GRAND BOULEVARD 4 OAKLAND 4 GRAND BOULEVARD 4 LOOP 4 OAKLAND 4 GRAND BOULEVARD 4 LOOP 4 OAKLAND 4 KENWOOD 4 CARAND 6 GRAND BOULEVARD 4 KENWOOD 5 GRAND BOULEVARD 6 GRAND BOULEVARD 7 OAKLAND 7 OAKLAND 8 OAKLAND 8 OAKLAND 9 OAKLAND 9 OAKLAND 9 OAKLAND 9 OAKLAND 1 OAKLAND | Unverified Unverified Verified Verified Verified Partially Verified Partially Verified Verified Unverified | 3/10/1978 - 2/11/1951 - |
| 20-03-227-032-0000 20-03-220-037-0000 17-35-101-030-0000 17-16-241-026-0000 17-16-241-026-0000 17-16-241-026-0000 17-16-235-022-0000 20-03-218-035-0000 20-03-218-035-0000 20-03-010-0000 20-03-00-010-0000 20-03-0406-023-0000 20-03-406-023-0000 20-03-219-035-0000 17-35-101-016-0000 17-35-101-016-0000 17-35-101-016-0000 17-35-101-016-0000 20-03-249-031-0000 20-11-121-2127-0000 20-11-101-017-0000 20-03-425-017-0000 20-03-425-017-0000 20-03-425-017-0000 20-03-425-017-0000 20-03-405-010-0000 20-03-405-010-0000 20-03-201-055-0000 | 4232 S COTTAGE GROVE AVE 4553 S EVANS AVE 5353 S EVANS AVE 610 E BOWEN AVE 610 E BOWEN AVE 415 S FINANCIAL PL 914 E 38TH ST 614 E 42ND ST 12 W VAN BUREN ST 3941 S ELLIS AVE 4331 S COTTAGE GROVE AVE 4331 S COTTAGE GROVE AVE 736 E 44TH ST 4462 S BERKELEY AVE 744 E 44TH ST 724 E 42ND ST 3723 S ELLIS AVE 3755 S ELLIS AVE 3755 S ELLIS AVE 3756 S LAKE PARK AVE 4734 S INGLESIDE AVE 6031 S WOODDLAWN AVE 4739 S COTTAGE GROVE AVE 4615 S ST LAWERNEC AVE 4616 S CHAMPLAIN AVE 4329 S LANGLEY AVE 4335 S LANGLEY AVE 4335 S LANGLEY AVE 4335 S LANGLEY AVE | Owned by City | - - - - - - - - | C1-3 RT-4 DC-16 RT-4 DX-16 RM-5 B1-1 DX-16 RM-5 B1-1 RT-4 RT-4 RT-4 RT-4 RT-4 RT-5 RM-5 RM-5 RM-5 RM-5 RM-5 RM-5 RM-5 RM | 4 GRAND BOULEVARD 4 OAKLAND 4 GRAND BOULEVARD | Unverified Unverified Verified Verified Verified Verified Partially Verified Verified Unverified | 3/10/1978 - 2/11/1951 - |
| 20-03-227-032-0000 20-03-220-037-0000 17-36-101-030-0000 17-16-241-026-0000 17-16-241-026-0000 17-16-241-026-0000 17-16-235-022-0000 20-03-218-035-0000 21-03-006-0000 20-02-103-006-0000 20-02-300-010-0000 20-03-300-010-0000 20-03-406-023-0000 20-03-219-035-0000 17-35-104-011-0000 20-03-219-035-0000 17-35-101-011-010000 17-35-101-011-010000 20-11-101-011-0000 20-11-101-011-0000 20-11-101-011-0000 20-11-011-011-0000 20-03-425-017-0000 20-03-425-017-0000 20-03-405-011-0000 20-03-405-011-0000 20-03-405-011-0000 20-03-405-011-0000 20-03-405-011-0000 20-03-405-011-0000 20-03-26-010-0000 20-03-226-012-0000 20-03-226-012-0000 | 4232 S COTTAGE GROVE AVE 4553 S EVANS AVE 4553 S EVANS AVE 610 E BOWEN AVE 610 E BOWEN AVE 415 S FINANCIAL PL 914 E 38TH ST 614 E 42ND ST 12 W VAN BUREN ST 3941 S ELUS AVE 4331 S COTTAGE GROVE AVE 4331 S COTTAGE GROVE AVE 3865 S LAKE PARK AVE 736 E 44TH ST 4462 S BERKELEY AVE 744 E 44TH ST 724 E 42ND ST 3723 S ELUIS AVE 3756 S LAKE PARK AVE 4734 S INGLESIDE AVE 6734 S INGLESIDE AVE 6735 S T LAWENCE AVE 4739 S COTTAGE GROVE AVE 4615 S ST LAWRENCE AVE 4335 S LANGLEY AVE 4332 S LANGLEY AVE 4332 S LANGLEY AVE 4332 S LANGLEY AVE 4335 S LANGLEY AVE 4335 S LANGLEY AVE 651 E PERSHING RD 710 E 43R0 ST | Owned by City | - - - - - - - - | C1-3 RT-4 DC-16 RT-4 DC-16 RT-5 RT-4 DX-16 RM-5 B1-1 POS-2 RT-4 RT-4 RT-4 RT-4 RM-5 RM-5 RM-5 RM-5 RM-5 RM-5 RM-5 RM-5 | 4 GRAND BOULEVARD 4 GRAND BOULEVARD 4 GRAND BOULEVARD 4 OAKLAND 4 GRAND BOULEVARD 4 LOOP 4 OAKLAND 4 GRAND BOULEVARD 4 LOOP 4 OAKLAND 4 KENWOOD 4 OAKLAND 4 GRAND BOULEVARD 4 GRAND BOULEVARD 4 GRAND BOULEVARD 4 GRAND BOULEVARD 4 OAKLAND 4 OAKLAND 4 OAKLAND 4 OAKLAND 4 OAKLAND 4 OAKLAND 6 OAKLAND 6 OAKLAND 7 OAKLAND 7 OAKLAND 8 OAKLAND 8 OAKLAND 9 OAKLAND | Unverified Unverified Verified Verified Verified Partially Verified Verified Verified Unverified | 3/10/1978 - 2/11/1951 - |
| 20-03-227-032-0000 20-03-420-037-0000 17-35-101-030-0000 20-03-214-030-0000 17-16-241-026-0000 17-36-2034-0000 20-03-218-035-0000 17-16-235-022-0000 20-02-103-006-0000 20-02-300-010-0000 17-35-104-010-0000 20-03-406-023-0000 20-03-406-026-0000 20-03-406-036-0000 17-35-101-016-0000 17-35-101-016-0000 17-35-101-016-0000 17-35-101-016-0000 17-35-101-016-0000 20-03-219-05-0000 20-03-219-05-0000 20-03-219-05-0000 20-03-425-017-0000 20-03-405-010-0000 20-03-405-013-0000 20-03-405-013-0000 20-03-405-013-0000 20-03-405-013-0000 20-03-201-055-00000 20-03-420-010-0000 20-03-420-010-0000 20-03-420-010-0000 20-03-420-010-0000 20-03-420-010-0000 20-03-420-010-0000 20-03-420-010-0000 20-03-420-010-0000 20-03-420-010-0000 20-03-420-010-0000 20-03-420-010-0000 20-03-420-010-0000 | 4232 S COTTAGE GROVE AVE 4553 S EVANS AVE 3753 S ELLIS AVE 610 E BOWEN AVE 415 S FINANCIAL PL 914 E 38TH ST 614 E 42ND ST 12 W VAN BUREN ST 3941 S ELLIS AVE 4331 S COTTAGE GROVE AVE 43815 S LAKE PARK AVE 736 E 44TH ST 4462 S BERKELEY AVE 744 E 42TH ST 724 E 42ND ST 3723 S ELLIS AVE 3757 S ELLIS AVE 3757 S ELLIS AVE 4734 S INGLESIDE AVE 5031 S WOODLAWN AVE 4739 S COTTAGE GROVE AVE 4616 S CHAMPLAIN AVE 4329 S LANGLEY AVE 4335 S LANGLEY AVE 651 E PERSHING RD 710 E 43RD ST 4556 S COTTAGE GROVE AVE | Owned by City | | C1-3 RT-4 DC-16 RT-4 DC-16 RT-5 RT-4 DX-16 B1-1 POS-2 RT-4 RT-4 RT-4 RT-4 RT-4 RT-4 RT-4 RT-4 | 4 GRAND BOULEVARD 4 KENWOOD 4 GAKLAND 4 KENWOOD 4 GRAND BOULEVARD 4 GRAND BOULEVARD 4 OAKLAND 4 CAND BOULEVARD 5 OAKLAND 6 OAKLAND 6 GRAND BOULEVARD 7 OAKLAND 7 OAKLAND 7 OAKLAND 8 KENWOOD 9 KENWOOD 9 KENWOOD 9 KENWOOD 9 KENWOOD 9 KENWOOD 9 GRAND BOULEVARD | Unverified Unverified Verified Verified Verified Partially Verified Verified Unverified | 3/10/1978 - 2/11/1951 - 4/19/1976 |
| 20-03-227-032-0000 20-03-227-032-0000 17-35-101-030-0000 17-16-241-026-0000 17-16-241-026-0000 17-16-241-026-0000 17-16-235-022-0000 20-03-218-035-0000 20-03-208-010-0000 20-03-006-0000 20-03-006-0000 20-03-006-0000 20-03-206-0000 20-03-218-035-0000 17-35-101-016-0000 17-35-101-016-0000 17-35-101-016-0000 17-35-101-016-0000 20-13-20-000 20-03-219-035-0000 20-03-219-035-0000 20-03-219-035-0000 20-03-219-035-0000 20-03-219-035-0000 20-03-219-035-0000 20-03-219-035-0000 20-03-219-035-0000 20-03-219-035-0000 20-03-219-035-0000 20-03-219-035-0000 20-03-219-035-0000 20-03-219-035-0000 20-03-219-035-0000 20-03-226-012-0000 20-03-226-012-0000 20-03-226-012-0000 20-03-202-0006-0000 | 4232 S COTTAGE GROVE AVE 4553 S EVANS AVE 3753 S ELLIS AVE 610 E BOWEN AVE 415 S FINANCIAL PL 914 E 38TH ST 614 E 42ND ST 12 W VAN BUREN ST 3941 S ELLIS AVE 4331 S COTTAGE GROVE AVE 4331 S COTTAGE GROVE AVE 736 E 44TH ST 4462 S BERKELEY AVE 744 E 44TH ST 724 E 42ND ST 3723 S ELLIS AVE 3755 S ELLIS AVE 3755 S ELLIS AVE 4734 S INGLESIDE AVE 4734 S INGLESIDE AVE 4734 S INGLESIDE AVE 4734 S INGLESIDE AVE 4735 S COTTAGE GROVE AVE 4615 S ST LAWENCE AVE 4615 S T LAWENCE AVE 4329 S LANGLEY AVE 4329 S LANGLEY AVE 4329 S LANGLEY AVE 4325 S LANGLEY AVE 6556 S COTTAGE GROVE AVE 5565 S COTTAGE GROVE AVE 710 E 43RD ST | Owned by City | | C1-3 RT-4 DC-16 RT-4 DX-16 RM-5 B1-1 DX-16 RM-5 B1-1 RT-4 RT-4 RT-4 RT-4 RT-4 RT-5 RM-5 RM-5 RM-5 RM-5 RM-5 RM-5 RM-5 RM | 4 GRAND BOULEVARD 4 GRAND BOULEVARD 4 GRAND BOULEVARD 4 OAKLAND 4 GRAND BOULEVARD 4 OAKLAND 6 GRAND BOULEVARD 6 GRAND BOULEVARD 7 OAKLAND 7 OAKLAND 7 OAKLAND 7 OAKLAND 7 OAKLAND 8 OAKLAND 8 OAKLAND 9 OAKLAND | Unverified Unverified Verified Verified Verified Verified Partially Verified Verified Unverified | 3/10/1978 - 2/11/1951 - 4/19/1976 - |
| 20-03-227-032-0000 20-03-420-037-0000 17-35-101-030-0000 17-16-241-026-0000 17-16-241-026-0000 17-16-241-026-0000 17-16-241-026-0000 17-16-235-022-0000 20-03-218-035-0000 20-02-103-006-0000 20-02-300-010-0000 20-03-300-010-0000 20-03-406-025-0000 20-03-219-035-0000 17-35-104-011-0000 17-35-101-011-010000 17-35-101-011-010000 17-35-101-011-010000 20-03-219-035-0000 20-11-101-011-0000 20-11-101-011-0000 20-03-425-017-0000 20-03-425-017-0000 20-03-425-017-0000 20-03-425-017-0000 20-03-425-017-0000 20-03-425-017-0000 20-03-425-017-0000 20-03-425-017-0000 20-03-425-017-0000 20-03-425-017-0000 20-03-425-017-0000 20-03-425-017-0000 20-03-425-017-0000 20-03-425-017-0000 20-03-425-017-0000 20-03-425-017-0000 20-03-425-017-0000 20-03-425-002-0000 20-03-426-003-0000 20-03-426-005-0000 20-03-426-005-0000 | 4232 S COTTAGE GROVE AVE 4553 S EVANS AVE 4553 S EVANS AVE 4553 S EVANS AVE 610 E BOWEN AVE 415 S FINANCIAL PL 914 E 38TH ST 614 E 42ND ST 12 W VAN BUREN ST 3941 S ELUS AVE 4331 S COTTAGE GROVE AVE 4331 S COTTAGE GROVE AVE 4381 S COTTAGE GROVE AVE 736 E 44TH ST 4462 S BERKELEY AVE 744 E 44TH ST 724 E 42ND ST 3723 S ELUIS AVE 3757 S ELUIS AVE 3756 S LAKE PARK AVE 4734 S INGLESIDE AVE 5031 S WOODLAWN AVE 4739 S COTTAGE GROVE AVE 4615 S ST LAWRENCE AVE 4615 S ST LAWRENCE AVE 4335 S LANGLEY AVE 4355 S COTTAGE GROVE AVE 4355 S COTTAGE GROVE AVE 4356 S COTTAGE GROVE AVE 4356 S COTTAGE GROVE AVE 4356 S COTTAGE GROVE AVE 510 E PERSHING RD 710 E 43RD ST 4556 S COTTAGE GROVE AVE 722 E PERSHING RD 643 E 46TH ST | Owned by City | | C1-3 RT-4 DC-16 RT-4 DC-16 RT-5 B1-1 POS-2 RT-4 RT-4 RT-4 RT-4 RT-4 RT-4 RT-5 RM-5 RM-5 RM-5 RM-5 RM-5 RM-5 RM-5 RM | 4 GRAND BOULEVARD 4 GRAND BOULEVARD 4 GRAND BOULEVARD 4 OAKLAND 4 GRAND BOULEVARD 4 LOOP 4 OAKLAND 4 GRAND BOULEVARD 4 LOOP 4 OAKLAND 4 GRAND BOULEVARD 4 OAKLAND 4 OAKLAND 4 OAKLAND 4 OAKLAND 6 OAKLAND 6 OAKLAND 7 OAKLAND 7 OAKLAND 8 OAKLAND 8 OAKLAND 9 OAKLAND | Unverified Unverified Verified Verified Verified Verified Partially Verified Verified Unverified | 3/10/1978 - 2/11/1951 - 4/19/1976 - 4/19/1976 |
| 20-03-227-032-0000 20-03-420-037-0000 17-35-101-030-0000 20-03-214-030-0000 17-16-241-026-0000 17-36-2034-0000 20-03-218-035-0000 17-16-235-022-0000 20-02-103-006-0000 20-02-300-010-0000 17-35-104-010-0000 20-03-406-023-0000 20-03-406-026-0000 20-03-201-035-0000 17-35-101-016-0000 17-35-101-016-0000 17-35-101-016-0000 17-35-101-016-0000 17-35-101-016-0000 20-03-219-05-0000 20-03-219-05-0000 20-03-205-0000 20-03-205-0000 20-03-205-0000 20-03-205-0000 20-03-205-0000 20-03-205-0000 20-03-205-0000 20-03-205-00000 20-03-205-00000 20-03-205-00000 20-03-205-000000 20-03-205-000000000000000000000000000000 | 4232 S COTTAGE GROVE AVE 4553 S EVANS AVE 3753 S ELLIS AVE 610 E BOWEN AVE 415 S FINANCIAL PL 914 E 38TH ST 614 E 42ND ST 12 W VAN BUREN ST 3941 S ELLIS AVE 4331 S COTTAGE GROVE AVE 3865 S LAKE PARK AVE 736 E 44TH ST 4462 S BERKELEY AVE 744 E 42TH ST 747 E 42TH ST 747 S ELLIS AVE 3757 S ELLIS AVE 3757 S ELLIS AVE 3757 S ELLIS AVE 4734 S INGLESIDE AVE 6031 S WOODLAWN AVE 4739 S COTTAGE GROVE AVE 4616 S CHAMPLAIN AVE 4335 S LANGLEY AVE 4335 S LANGLEY AVE 4335 S LANGLEY AVE 4318 S T LAWRENCE AVE 4616 S CHAMPLAIN AVE 4329 S LANGLEY AVE 4335 S LANGLEY AVE 651 E PERSHING RD 710 E 43RD ST 4556 S COTTAGE GROVE AVE 722 E PERSHING RD 643 E 46TH ST 8439 E 43RD ST | Owned by City | | C1-3 RT-4 DC-16 RT-4 DC-16 RT-5 B1-1 POS-2 RT-4 RT-4 RT-4 RT-4 RT-4 RT-4 RT-4 RT-4 | 4 GRAND BOULEVARD 4 GRAND BOULEVARD 4 OAKLAND 4 GRAND BOULEVARD 4 OAKLAND 4 GRAND BOULEVARD 4 LOOP 4 OAKLAND 4 KENWOOD 4 OAKLAND 4 KENWOOD 4 GRAND BOULEVARD 4 KENWOOD 4 GRAND BOULEVARD 4 GRAND BOULEVARD 4 OAKLAND 4 OAKLAND 4 OAKLAND 4 OAKLAND 6 OAKLAND 6 OAKLAND 7 OAKLAND 7 OAKLAND 7 OAKLAND 7 OAKLAND 8 OAKLAND 8 OAKLAND 9 OAKLAND | Unverified Unverified Verified Verified Verified Partially Verified Verified Unverified Verified Verified Verified | 3/10/1978 - 2/11/1951 - 4/19/1976 - |
| 20-03-227-032-0000 20-03-227-032-0000 17-35-101-030-0000 17-16-241-026-0000 17-16-241-026-0000 17-16-241-026-0000 17-16-235-002-0000 20-03-218-035-0000 20-03-218-035-0000 20-02-103-006-0000 20-02-300-010-0000 20-03-010-0000 20-03-010-0000 20-03-006-023-0000 20-03-219-035-0000 20-03-219-035-0000 17-35-101-016-0000 17-35-101-016-0000 17-35-101-016-0000 17-35-101-016-0000 20-13-2127-0000 20-11-101-013-0000 20-11-101-013-0000 20-13-25-017-0000 20-13-425-017-0000 20-03-425-017-0000 20-03-425-017-0000 20-03-425-017-0000 20-03-425-017-0000 20-03-226-022-0000 20-03-226-022-0000 20-03-226-022-0000 20-03-226-005-0000 20-03-226-005-0000 20-03-226-005-0000 20-03-226-005-0000 20-03-226-005-0000 20-03-226-005-0000 20-03-226-005-0000 20-03-025-0000 20-03-025-0000 20-03-025-0000 20-03-025-0000 20-03-025-0000 20-03-025-0000 20-03-025-0000 20-03-025-0000 21-16-235-008-0000 | 4232 S COTTAGE GROVE AVE 4553 S EVANS AVE 3753 S ELUS AVE 610 E BOWEN AVE 415 S FINANCIAL PL 914 E 38TH ST 614 E 42ND ST 12 W VAN BUREN ST 3941 S ELUS AVE 4331 S COTTAGE GROVE AVE 4331 S COTTAGE GROVE AVE 736 E 44TH ST 744E 24 TH ST 744E 24 TH ST 742 E 42ND ST 7723 S ELUS AVE 3755 S ELUS AVE 3755 S ELUS AVE 3756 S LAKE PARK AVE 4734 S INGLESIDE AVE 6135 S T LAWENCE AVE 4734 S INGLESIDE AVE 615 S T LAWRENCE AVE 4615 S T LAWRENCE AVE 4329 S LANGLEY AVE 4335 S LANGLEY AVE 4356 S COTTAGE GROVE AVE 4516 S C FRESHING RD 710 E 43RD ST 4556 S COTTAGE GROVE AVE 4522 E PERSHING RD 643 E 48TH ST 839 E 43RD ST 839 E 43RD ST 839 E 43RD ST 839 E 43RD ST | Owned by City | | C1-3 RT-4 DC-16 RT-4 DX-16 RM-5 B1-1 DX-16 RM-5 B1-1 RT-4 RT-4 RT-4 RT-4 RT-4 RT-5 RM-5 RM-5 RM-5 RM-5 RM-5 RM-5 RM-5 RM | 4 GRAND BOULEVARD 4 GRAND BOULEVARD 4 GRAND BOULEVARD 4 OAKLAND 4 GRAND BOULEVARD 4 OAKLAND 6 GRAND BOULEVARD 4 OAKLAND 6 GRAND BOULEVARD 6 OAKLAND 7 OAKLAND 7 OAKLAND 7 OAKLAND 7 OAKLAND 7 OAKLAND 8 OAKLAND 8 OAKLAND 9 OAKLAND | Unverified Unverified Verified Verified Verified Verified Partially Verified Verified Unverified Verified Verified Verified Verified Verified Verified Verified Verified | 3/10/1978 - 2/11/1951 - 4/19/1976 - 4/19/1976 |
| 20-03-227-032-0000 20-03-420-037-0000 17-35-101-030-0000 17-16-241-026-0000 17-16-241-026-0000 17-16-241-026-0000 17-16-241-026-0000 17-16-231-034-0000 20-03-218-035-0000 20-02-103-006-0000 20-02-300-010-0000 20-02-300-010-0000 20-03-219-035-0000 20-03-219-035-0000 20-03-219-035-0000 17-35-101-011-01000 20-03-219-035-0000 20-11-101-013-0000 20-11-101-013-0000 20-11-101-013-0000 20-03-219-035-0000 20-03-219-035-0000 20-03-219-035-0000 20-03-215-010-0000 20-03-425-017-0000 20-03-425-017-0000 20-03-425-017-0000 20-03-425-017-0000 20-03-425-017-0000 20-03-425-017-0000 20-03-425-017-0000 20-03-425-017-0000 20-03-425-017-0000 20-03-22-006-0000 20-03-22-006-0000 20-03-22-006-0000 20-03-22-006-0000 20-03-230-025-0000 21-35-104-024-0000 17-35-104-024-0000 | 4232 S COTTAGE GROVE AVE 4553 S EVANS AVE 4553 S EVANS AVE 510 E BOWEN AVE 610 E BOWEN AVE 415 S FINANCIAL PL 914 E 38TH ST 614 E 42ND ST 12 W VAN BUREN ST 3941 S ELUS AVE 4331 S COTTAGE GROVE AVE 4331 S COTTAGE GROVE AVE 3865 S LAKE PARK AVE 736 E 44TH ST 4462 S BERKELEY AVE 744 E 44TH ST 724 E 42ND ST 3723 S ELUIS AVE 3756 S LAKE PARK AVE 4734 S INGLESIDE AVE 5031 S WOODLAWN AVE 4739 S COTTAGE GROVE AVE 4615 S ST LAWRENCE AVE 4616 S CHAMPLAIN AVE 4339 S LANGLEY AVE 4335 S LANGLEY AVE 4336 S COTTAGE GROVE AVE 4325 E LERSHING RD 710 E 43RD ST 4556 S COTTAGE GROVE AVE 422 E PERSHING RD 643 E 46TH ST 839 E 43RD ST 18 W VAN BUREN ST 900 E OAKWOOD BLVD | Owned by City | | C1-3 RT-4 DC-16 RT-4 DC-16 RT-5 B1-1 POS-2 RT-4 RT-4 RT-4 RT-4 RT-4 RT-4 RT-5 RM-5 RM-5 RM-5 RT-4 RT-4 RT-4 RM-5 RM-5 RT-4 RT-4 RT-4 RM-5 RT-4 RT-4 RM-5 RT-4 RT-4 RT-4 RT-4 RT-4 RT-4 RT-4 RM-5 RT-4 RT-4 RT-4 RT-4 RT-4 RT-4 RT-4 RT-4 | 4 GRAND BOULEVARD 4 GRAND BOULEVARD 4 ORAND BOULEVARD 4 OAKLAND 4 GRAND BOULEVARD 4 OAKLAND 4 GRAND BOULEVARD 4 OAKLAND 4 GRAND BOULEVARD 4 LOOP 4 OAKLAND 4 CARAND BOULEVARD 4 GRAND BOULEVARD 4 GRAND BOULEVARD 4 GRAND BOULEVARD 4 OAKLAND 4 OAKLAND 4 OAKLAND 4 OAKLAND 4 OAKLAND 4 OAKLAND 4 CARAND BOULEVARD 4 GRAND BOU | Unverified Unverified Verified Verified Verified Verified Partially Verified Verified Unverified Verified Unverified | 3/10/1978 - 2/11/1951 - 4/19/1976 - 4/19/1976 |
| 20-03-227-032-0000 20-03-227-032-0000 17-35-101-030-0000 17-36-101-030-0000 17-36-241-026-0000 17-36-241-026-0000 17-36-235-022-0000 20-03-218-035-0000 20-03-218-035-0000 20-03-006-0000 20-03-006-0000 20-03-006-0000 20-03-006-0000 20-03-206-0000 20-03-219-035-0000 17-35-101-031-0000 17-35-101-031-0000 17-35-101-031-0000 17-35-101-031-0000 20-13-121-127-0000 20-13-06-0000 20-03-405-010-0000 20-13-201-050-0000 20-03-405-010-0000 20-03-405-010-0000 20-03-405-010-0000 20-03-201-055-0000 20-03-226-002-0000 20-03-226-002-0000 20-03-226-002-0000 20-03-226-0000 20-03-226-0000 20-03-226-0000 20-03-226-0000 20-03-26-0000 20-03-26-0000 20-03-26-0000 20-03-26-0000 21-6-235-008-0000 21-6-235-008-0000 21-6-235-008-0000 21-13-35-104-024-0000 20-03-01-03-01-0000 | 4232 S COTTAGE GROVE AVE 4553 S EVANS AVE 5353 S EVANS AVE 610 E BOWEN AVE 610 E BOWEN AVE 415 S FINANCIAL PL 914 E 38TH ST 614 E 42ND ST 12 W VAN BUREN ST 3941 S ELLIS AVE 4331 S COTTAGE GROVE AVE 3365 S LAKE PARK AVE 736 E 44TH ST 744 E 44TH ST 724 E 42ND ST 3723 S ELLIS AVE 3755 S LLIS AVE 3755 S LLIS AVE 3755 S LLIS AVE 3755 S LAKE PARK AVE 4734 S INGLESIDE AVE 6015 S T AVE 6015 S T AVENDED AVE 4029 S LANGLEY AVE 4329 S LANGLEY AVE 4329 S LANGLEY AVE 4329 S LANGLEY AVE 631 E PERSHING RD 710 E 43RD ST 4556 S COTTAGE GROVE AVE 651 E PERSHING RD 710 E 43RD ST 456 S COTTAGE GROVE AVE 663 E PERSHING RD 710 E 43RD ST 856 S COTTAGE GROVE AVE 722 E PERSHING RD 643 E 4GTH ST 839 E 43RD ST 18 W VAN BUREN ST 900 E OAKWOOD BLVD 9370 S LAKEPARK AVE | Owned by City | | C1-3 RT-4 DC-16 RT-4 DX-16 RT-4 DX-16 B1-1 POS-2 RT-4 RT-4 RT-4 RT-4 RT-4 RT-4 RT-5 RT-5 RT-5 RT-5 RT-6 RT-7 RT-7 RT-7 RT-7 RT-1 RT-1 RT-1 RT-1 RT-1 RT-1 RT-1 RT-1 | 4 GRAND BOULEVARD 4 GRAND BOULEVARD 4 OAKLAND 4 GRAND BOULEVARD 4 OAKLAND 4 GRAND BOULEVARD 4 LOOP 4 OAKLAND 4 KENWOOD 4 OAKLAND 4 KENWOOD 4 GRAND BOULEVARD 4 KENWOOD 4 GRAND BOULEVARD 4 GRAND BOULEVARD 4 OAKLAND 4 OAKLAND 4 OAKLAND 6 OAKLAND 6 OAKLAND 7 OAKLAND 7 OAKLAND 7 OAKLAND 8 OAKLAND 9 OAKLAND | Unverified Unverified Verified Verified Verified Verified Partially Verified Verified Unverified | 3/10/1978 - 2/11/1951 - 4/19/1976 - 4/19/1976 |
| 20-03-227-032-0000 20-03-227-032-0000 17-35-101-030-0000 17-16-241-026-0000 17-16-241-026-0000 17-16-241-026-0000 17-16-235-022-0000 20-03-218-035-0000 20-02-103-006-0000 20-02-300-010-0000 20-02-300-010-0000 20-02-300-010-0000 20-03-306-023-0000 20-03-219-035-0000 17-35-104-011-031-0000 17-35-101-011-010000 17-35-101-011-0000 20-13-101-011-0000 20-13-21-011-010-0000 20-13-25-010-0000 20-13-25-010-0000 20-13-05-0000 20-03-425-017-0000 20-03-426-017-0000 20-03-226-022-0000 20-03-226-022-0000 20-03-226-022-0000 20-03-226-025-0000 20-03-226-025-0000 20-03-226-025-0000 20-03-226-025-0000 20-03-226-025-0000 20-03-226-025-0000 20-03-25-0000 20-03-25-0000 20-03-25-0000 20-03-25-0000 20-03-25-0000 20-03-25-0000 20-03-25-0000 20-03-25-0000 20-03-25-0000 21-16-255-008-0000 21-16-255-008-0000 21-16-255-008-0000 21-16-255-008-0000 21-16-255-008-0000 21-16-255-008-0000 21-16-255-008-0000 21-16-255-008-0000 21-16-255-008-0000 21-16-255-008-0000 21-16-255-008-0000 21-16-255-008-0000 21-16-255-008-0000 21-16-255-008-0000 21-16-255-008-0000 21-16-255-008-0000 21-16-255-008-0000 21-16-255-008-0000 21-16-255-008-0000 21-16-255-008-0000 21-16-255-008-0000 21-16-255-008-0000 21-16-255-008-0000 21-16-255-008-0000 | 4232 S COTTAGE GROVE AVE 4553 S EVANS AVE 3753 S ELUS AVE 610 E BOWEN AVE 415 S FINANCIAL PL 914 E 38TH ST 614 E 42ND ST 12 W VAN BUREN ST 3941 S ELUS AVE 4331 S COTTAGE GROVE AVE 4331 S COTTAGE GROVE AVE 736 E 44TH ST 744E 24 TH ST 744E 24 TH ST 744 E 44TH ST 744 E 44TH ST 744 E 44TH ST 744 E 44TH ST 743 S ELUS AVE 3755 S ELUS AVE 3755 S ELUS AVE 3755 S ELUS AVE 4734 S INGLESIDE AVE 6438 S LAKE PARK AVE 4734 S INGLESIDE AVE 6438 S ST LAWRENCE AVE 6461 S C HAMPLAIN AVE 4329 S LANGLEY AVE 4335 S LANGLEY AVE 4335 S LANGLEY AVE 4335 S LANGLEY AVE 4356 S COTTAGE GROVE AVE 4361 S CHAMPLAIN AVE 4375 S ELUS ST 4556 S COTTAGE GROVE AVE 6438 S LANGLEY AVE 6448 S LANGLEY AVE 6458 S LANGLEY AVE 6458 S LANGLEY AVE 6468 S CHAWNOOD BLVD 6478 S LANGLEY AVE 64 | Owned by City | | C1-3 RT-4 DC-16 RT-4 DX-16 RT-5 B1-1 DX-16 RT-5 B1-1 POS-2 RT-4 RT-4 RT-4 RT-4 RT-4 RT-4 RT-5 RM-5 RM-5 RM-5 RM-5 RM-5 RM-5 RM-5 RM | 4 GRAND BOULEVARD 4 GRAND BOULEVARD 4 OAKLAND 4 GRAND BOULEVARD 4 OAKLAND 6 GRAND BOULEVARD 6 GRAND BOULEVARD 6 GRAND BOULEVARD 7 OAKLAND 7 OAKLAND 7 OAKLAND 7 OAKLAND 7 OAKLAND 7 OAKLAND 8 OAKLAND 9 OAKLAND | Unverified Unverified Verified Verified Verified Verified Verified Verified Verified Verified Unverified | 3/10/1978 - 2/11/1951 - 4/19/1976 - 4/19/1976 |
| 20-03-227-032-0000 20-03-420-037-0000 17-35-101-030-0000 17-16-241-026-0000 17-16-241-026-0000 17-16-241-026-0000 17-16-235-022-0000 20-03-218-035-0000 20-03-208-010-0000 20-03-300-010-0000 20-03-300-010-0000 20-03-300-010-0000 20-03-218-035-0000 20-03-219-035-0000 20-03-219-035-0000 17-35-101-011-01000 20-03-219-035-0000 20-11-101-015-0000 20-11-101-017-0000 20-11-101-017-0000 20-03-425-017-0000 20-03-425-017-0000 20-03-425-017-0000 20-03-425-017-0000 20-03-425-017-0000 20-03-425-017-0000 20-03-425-017-0000 20-03-425-017-0000 20-03-425-017-0000 20-03-425-017-0000 20-03-26-025-0000 20-03-26-025-0000 20-03-26-035-0000 20-03-26-005-0000 20-03-26-005-0000 20-03-26-005-0000 20-03-26-005-0000 20-03-26-005-0000 20-03-26-005-0000 20-03-21-003-31-00000 20-03-21-008-0000 20-03-21-008-0000 20-03-21-008-0000 20-03-21-008-0000 20-03-21-008-0000 20-03-21-008-0000 20-03-21-008-0000 | 4232 S COTTAGE GROVE AVE 4553 S EVANS AVE 4553 S EVANS AVE 510 E BOWEN AVE 610 E BOWEN AVE 415 S FINANCIAL PL 914 E 38TH ST 614 E 42ND ST 12 W VAN BUREN ST 3941 S ELUS AVE 4331 S COTTAGE GROVE AVE 4331 S COTTAGE GROVE AVE 4331 S COTTAGE GROVE AVE 736 E 44TH ST 4462 S BERKELEY AVE 744 E 44TH ST 724 E 42ND ST 3723 S ELUIS AVE 3757 S ELUIS AVE 3756 S LAKE PARK AVE 4734 S INGLESIDE AVE 5031 S WOODLAWN AVE 4739 S COTTAGE GROVE AVE 4615 S ST LAWRENCE AVE 4616 S CATAGE GROVE AVE 4335 S LANGLEY AVE 4335 S LANGLEY AVE 4335 S LANGLEY AVE 4335 S LANGLEY AVE 4336 S COTTAGE GROVE AVE 4336 S COTTAGE GROVE AVE 4336 S COTTAGE GROVE AVE 4336 S LANGLEY AVE 4336 S LANGLEY AVE 4336 S LANGLEY AVE 4336 S COTTAGE GROVE AVE 710 E 438D ST 15 E 438D ST 18 W VAN BUREN ST 900 E OAKWOOD BLVD 1970 S LAKE PARK AVE 4249 S OREKEL BLVD 622 E BOWEN AVE | Owned by City | | C1-3 RT-4 DC-16 RT-4 DC-16 RT-4 DX-16 RM-5 B1-1 POS-2 RT-4 RT-4 RT-4 RT-4 RM-5 RM-5 RM-5 RM-5 RM-5 RT-4 RT-4 RT-4 RT-4 RM-5 RM-5 RT-4 RT-4 RT-4 RT-4 RM-5 RM-5 RT-4 RT-4 RT-4 RT-4 RT-4 RT-5 RM-5 RT-4 RT-4 RT-4 RT-4 RT-4 RT-4 RT-4 RT-4 | 4 GRAND BOULEVARD 4 GRAND BOULEVARD 4 ORAND BOULEVARD 4 OAKLAND 4 GRAND BOULEVARD 4 LOOP 4 OAKLAND 4 GRAND BOULEVARD 4 ICOP 4 OAKLAND 4 KENWOOD 4 GRAND BOULEVARD 4 OAKLAND 4 OAKLAND 4 OAKLAND 4 OAKLAND 6 GRAND BOULEVARD 7 OAKLAND 8 OAKLAND 9 OAKLAND | Unverified Unverified Verified Verified Verified Verified Partially Verified Verified Unverified | 3/10/1978 - 2/11/1951 - 4/19/1976 - 4/19/1976 |
| 20-03-227-032-0000 20-03-227-032-0000 17-35-101-030-0000 17-16-241-026-0000 17-16-241-026-0000 17-16-241-026-0000 17-35-102-034-0000 20-03-218-035-0000 20-03-218-035-0000 20-03-208-010-0000 20-03-406-023-0000 20-03-406-023-0000 20-03-219-035-0000 20-03-219-035-0000 17-35-101-016-0000 17-35-101-016-0000 17-35-101-010-0000 20-11-101-013-0000 20-11-101-013-0000 20-11-101-013-0000 20-13-25-017-0000 20-13-25-017-0000 20-13-25-017-0000 20-13-25-017-0000 20-13-25-017-0000 20-13-25-017-0000 20-03-425-017-0000 20-03-425-017-0000 20-03-226-003-0000 20-03-226-003-0000 20-03-226-00000 20-03-226-00000 20-03-226-00000 20-03-226-00000 20-03-226-00000 20-03-226-000000 20-03-226-000000 20-03-226-000000 20-03-210-03-0000 21-16-235-008-0000 17-35-104-024-0000 20-02-120-008-0000 20-03-214-035-0000 20-03-214-035-0000 20-03-214-035-0000 | 4232 S COTTAGE GROVE AVE 4553 S EVANS AVE 5353 S EVANS AVE 610 E BOWEN AVE 610 E BOWEN AVE 415 S FINANCIAL PL 914 E 38TH ST 614 E 42ND ST 12 W VAN BUREN ST 3941 S ELLIS AVE 4331 S COTTAGE GROVE AVE 3365 S LAKE PARK AVE 736 E 44TH ST 744 E 44TH ST 744 E 44TH ST 742 E 42ND ST 7372 S ELLIS AVE 3755 S ELLIS AVE 3755 S ELLIS AVE 3755 S LAKE PARK AVE 4734 S INGLESIDE AVE 615 S ST LAWENDE AVE 6415 S ST LAWENCE AVE 6416 S CHAMPLAIN AVE 4329 S LANGLEY AVE 651 E PERSHING RD 710 E 43RD ST 710 E 43RD ST 18 W VAN BUREN ST 18 W VAN BUREN ST 18 W VAN BUREN ST 1900 E OAKWOOD BLVD 3970 S LAKE PARK AVE 4249 S OREKELEY AVE 4249 S OREKELEY AVE 6416 S CHAMPLAIN GROVE AVE 6516 S COTTAGE GROVE AVE 6518 PERSHING RD 710 E 43RD ST 18 W VAN BUREN ST 1900 E OAKWOOD BLVD 3970 S LAKE PARK AVE 4249 S OREKELE BLVD 622 E BOWEN AVE | Owned by City | | C1-3 RT-4 DC-16 RT-4 DX-16 RM-5 RT-4 DX-16 RM-5 B1-1 PDS-2 RT-4 RT-4 RT-4 RT-4 RT-4 RM-5 RM-5 RM-5 RM-5 RM-5 RM-5 RM-5 RM-5 | 4 GRAND BOULEVARD 4 GRAND BOULEVARD 4 OAKLAND 4 GRAND BOULEVARD 4 OAKLAND 4 GRAND BOULEVARD 4 LOOP 4 OAKLAND 4 KENWOOD 4 OAKLAND 4 KENWOOD 5 GRAND BOULEVARD 4 GRAND BOULEVARD 4 CARAND BOULEVARD 5 GRAND BOULEVARD 6 GRAND BOULEVARD 7 OAKLAND 7 OAKLAND 7 OAKLAND 7 OAKLAND 7 OAKLAND 8 OAKLAND 8 OAKLAND 9 OAKLAND | Unverified Unverified Verified Verified Verified Verified Partially Verified Verified Unverified | 3/10/1978 - 2/11/1951 - 4/19/1976 - 4/19/1976 |
| 20-03-227-032-0000 20-03-420-037-0000 17-35-101-030-0000 17-16-241-026-0000 17-16-241-026-0000 17-16-241-026-0000 17-16-235-022-0000 20-03-218-035-0000 20-03-208-010-0000 20-03-300-010-0000 20-03-300-010-0000 20-03-300-010-0000 20-03-218-035-0000 20-03-219-035-0000 20-03-219-035-0000 17-35-101-011-01000 20-03-219-035-0000 20-11-101-015-0000 20-11-101-017-0000 20-11-101-017-0000 20-03-425-017-0000 20-03-425-017-0000 20-03-425-017-0000 20-03-425-017-0000 20-03-425-017-0000 20-03-425-017-0000 20-03-425-017-0000 20-03-425-017-0000 20-03-425-017-0000 20-03-425-017-0000 20-03-26-025-0000 20-03-26-025-0000 20-03-26-035-0000 20-03-26-005-0000 20-03-26-005-0000 20-03-26-005-0000 20-03-26-005-0000 20-03-26-005-0000 20-03-26-005-0000 20-03-21-003-31-00000 20-03-21-008-0000 20-03-21-008-0000 20-03-21-008-0000 20-03-21-008-0000 20-03-21-008-0000 20-03-21-008-0000 20-03-21-008-0000 | 4232 S COTTAGE GROVE AVE 4553 S EVANS AVE 4553 S EVANS AVE 510 E BOWEN AVE 610 E BOWEN AVE 415 S FINANCIAL PL 914 E 38TH ST 614 E 42ND ST 12 W VAN BUREN ST 3941 S ELUS AVE 4331 S COTTAGE GROVE AVE 4331 S COTTAGE GROVE AVE 4331 S COTTAGE GROVE AVE 736 E 44TH ST 4462 S BERKELEY AVE 744 E 44TH ST 724 E 42ND ST 3723 S ELUIS AVE 3757 S ELUIS AVE 3756 S LAKE PARK AVE 4734 S INGLESIDE AVE 5031 S WOODLAWN AVE 4739 S COTTAGE GROVE AVE 4615 S ST LAWRENCE AVE 4616 S CATAGE GROVE AVE 4335 S LANGLEY AVE 4335 S LANGLEY AVE 4335 S LANGLEY AVE 4335 S LANGLEY AVE 4336 S COTTAGE GROVE AVE 4336 S COTTAGE GROVE AVE 4336 S COTTAGE GROVE AVE 4336 S LANGLEY AVE 4336 S LANGLEY AVE 4336 S LANGLEY AVE 4336 S COTTAGE GROVE AVE 710 E 438D ST 15 E 438D ST 18 W VAN BUREN ST 900 E OAKWOOD BLVD 1970 S LAKE PARK AVE 4249 S OREKEL BLVD 622 E BOWEN AVE | Owned by City | | C1-3 RT-4 DC-16 RT-4 DC-16 RT-4 DX-16 RM-5 B1-1 POS-2 RT-4 RT-4 RT-4 RT-4 RM-5 RM-5 RM-5 RM-5 RM-5 RT-4 RT-4 RT-4 RT-4 RM-5 RM-5 RT-4 RT-4 RT-4 RT-4 RM-5 RM-5 RT-4 RT-4 RT-4 RT-4 RT-4 RT-5 RM-5 RT-4 RT-4 RT-4 RT-4 RT-4 RT-4 RT-4 RT-4 | 4 GRAND BOULEVARD 4 GRAND BOULEVARD 4 ORAND BOULEVARD 4 OAKLAND 4 GRAND BOULEVARD 4 LOOP 4 OAKLAND 4 GRAND BOULEVARD 4 ICOP 4 OAKLAND 4 KENWOOD 4 GRAND BOULEVARD 4 OAKLAND 4 OAKLAND 4 OAKLAND 4 OAKLAND 6 GRAND BOULEVARD 7 OAKLAND 8 OAKLAND 9 OAKLAND | Unverified Unverified Verified Verified Verified Verified Partially Verified Verified Unverified | 3/10/1978 - 2/11/1951 - 4/19/1976 - 4/19/1976 |

| 20-02-315-011-0000 | 4616 S DREXEL BLVD | Owned by City - | RM-5 | 4 KENWOOD | Unverified | - |
|--------------------------------------------------------------------------------------|--------------------------------------------------------------------------------------|-------------------------------------------------------|----------------------|-----------------------------------------------------|----------------------------------------|--------------|
| 20-02-102-009-0000 | 3977 S DREXEL BLVD | Owned by City - | B3-3 | 4 OAKLAND | Unverified | |
| 20-02-102-017-0000 | 836 E 40TH ST | Owned by City - | RM-5 | 4 OAKLAND | Unverified | |
| 20-02-307-021-0000 20-02-113-022-0000 | 4441 S ELLIS AVE 4143 S DREXEL BLVD | Owned by City - | RT-4 RM-5 | 4 KENWOOD 4 OAKLAND | Unverified Unverified | - |
| | | Owned by City - | | | | - |
| 17-35-101-014-0000 17-35-101-021-0000 | 3717 S ELLIS AVE 3735 S ELLIS AVE | Owned by City - Owned by City - | RM-5 RM-5 | 4 OAKLAND 4 OAKLAND | Unverified Unverified | |
| 20-03-223-024-0000 | 534 E 43RD ST | Owned by City - | RT-4 | 4 GRAND BOULEVARD | Unverified | _ |
| 17-35-101-024-0000 | 3818 S ELLIS AVE | Owned by City - | PD 840 | 4 OAKLAND | Unverified | _ |
| 17-35-101-073-0000 | 3764 S LAKE PARK AVE | Owned by City - | RM-5 | 4 OAKLAND | Unverified | _ |
| 20-11-216-063-0000 | 4800 S LAKE PARK AVE | Owned by City - | PD 61 | 4 KENWOOD | Unverified | |
| 20-10-226-048-0000 | 710 E 50TH PL | Owned by City - | RM-5 | 4 GRAND BOULEVARD | Unverified | |
| 20-11-100-016-0000 | 4735 S COTTAGE GROVE AVE | Owned by City - | RM-5 | 4 KENWOOD | Unverified | |
| 20-03-208-010-0000 | 743 E OAKWOOD BLVD | Owned by City - | RM-5 | 4 GRAND BOULEVARD | Unverified | |
| 17-16-235-029-0000 | 333 S PLYMOUTH CT | Owned by City Y | DX-16 | 4 LOOP | Partially Verified | |
| 20-02-120-006-0000 | 4245 S DREXEL BLVD | Owned by City - | RM-5 | 4 OAKLAND | Verified | 1/9/1987 - |
| 17-34-122-036-0000 | 3405 S GILES AVE | Owned by City - | RS-3 | 4 DOUGLAS | Verified | 11/18/1992 - |
| 20-02-106-040-0000 | 4043 S DREXEL BLVD | Owned by City - | RM-5 | 4 OAKLAND | Verified | 8/23/1977 - |
| 20-03-211-030-0000 | 4012 S COTTAGE GROVE AVE | Owned by City - | C1-3 | 4 GRAND BOULEVARD 4 LOOP | Verified | 12/27/1978 - |
| 17-15-308-021-0000 17-15-308-022-0000 | 1136 S WABASH AVE 1146 S WABASH AVE | Owned by City - Owned by City - | PD 1326 PD 1326 | 4 LOOP 4 LOOP | Unverified Unverified | - |
| 20-02-106-016-0000 | 853 E 40TH ST | Owned by City - | RM-5 | 4 OAKLAND | Verified | 5/20/1997 - |
| 20-02-103-041-0000 | 3928 S LAKE PARK AVE | Owned by City - | B3-3 | 4 OAKLAND | Unverified | |
| 17-35-103-002-0000 | 857 E PERSHING RD | Owned by City - | RM-5 | 4 OAKLAND | Unverified | _ |
| 20-03-214-027-0000 | 604 E BOWEN AVE | Owned by City - | RT-4 | 4 GRAND BOULEVARD | Unverified | |
| 20-03-225-022-0000 | 626 E 43RD ST | Owned by City - | RT-4 | 4 GRAND BOULEVARD | Unverified | |
| 17-35-104-007-0000 | 3859 S LAKE PARK AVE | Owned by City - | RM-5 | 4 OAKLAND | Unverified | |
| 17-35-104-008-0000 | 3861 S LAKE PARK AVE | Owned by City - | RM-5 | 4 OAKLAND | Unverified | |
| 20-02-102-011-0000 | 3981 S DREXEL BLVD | Owned by City - | B3-3 | 4 OAKLAND | Unverified | |
| 20-02-102-030-0000 | 3984 S ELLIS AVE | Owned by City - | RM-5 | 4 OAKLAND | Unverified | |
| 20-03-211-022-0000 | 753 E 40TH ST | Owned by City - | RM-5 | 4 GRAND BOULEVARD | Unverified | - |
| 20-03-211-023-0000 | 755 E 40TH ST | Owned by City - | RM-5 | 4 GRAND BOULEVARD | Unverified | - |
| 20-02-114-017-0000 | 1032 E 41ST ST | Owned by City - | RM-5 | 4 OAKLAND | Unverified | |
| 20-02-312-017-0000 | 4508 S ELLIS AVE | Owned by City - | RT-4 | 4 KENWOOD | Unverified | - |
| 20-02-312-042-0000 20-02-117-039-0000 | 4552 S ELLIS AVE 4156 S LAKE PARK AVE | Owned by City - Owned by City - | RT-4 RM-5 | 4 KENWOOD 4 OAKLAND | Unverified Unverified | - |
| 17-35-101-006-0000 | 3711 S ELLIS AVE | Owned by City - | RM-5 | 4 OAKLAND | Unverified | |
| 17-35-101-005-0000 | 3721 S ELLIS AVE | Owned by City - | RM-5 | 4 OAKLAND | Unverified | |
| 20-02-404-072-0000 | 4555 S LAKE PARK AVE | Owned by City - | RM-5 | 4 KENWOOD | Unverified | _ |
| 20-11-100-020-0000 | 4757 S COTTAGE GROVE AVE | Owned by City - | RM-5 | 4 KENWOOD | Unverified | _ |
| 20-10-217-028-0000 | 4914 S FORRESTVILLE AVE | Owned by City - | RM-5 | 4 GRAND BOULEVARD | Unverified | |
| 20-10-218-009-0000 | 4927 S FORRESTVILLE AVE | Owned by City - | RM-5 | 4 GRAND BOULEVARD | Unverified | |
| 20-10-218-011-0000 | 4939 S FORRESTVILLE AVE | Owned by City - | RM-5 | 4 GRAND BOULEVARD | Unverified | |
| 20-10-211-007-0000 | 4823 S ST LAWRENCE AVE | Owned by City - | RM-5 | 4 GRAND BOULEVARD | Unverified | |
| 20-10-214-033-0000 | 4836 S COTTAGE GROVE AVE | Owned by City - | C2-3 | 4 GRAND BOULEVARD | Unverified | |
| 20-03-201-066-0000 | 3920 S LANGLEY AVE | Owned by City - | B3-3 | 4 GRAND BOULEVARD | Unverified | |
| 17-27-306-079-0000 | 300 E 29TH ST | Owned by City Y | RT-4 | 4 DOUGLAS | Verified | 2/6/1917 - |
| 20-03-425-032-0000 | 4644 S CHAMPLAIN AVE | Owned by City - | B1-1 | 4 GRAND BOULEVARD | Unverified | - |
| 20-03-225-031-0000 | 4212 S LANGLEY AVE | Owned by City - | RT-4 | 4 GRAND BOULEVARD | Unverified | |
| 20-02-303-007-0000 | 4317 S BERKELEY AVE | Owned by City - | RT-4 | 4 KENWOOD | Partially Verified | 8/22/1977 - |
| 20-02-121-013-0000 | 1014 E 43RD ST | Owned by City - | B3-3 | 4 OAKLAND | Verified | 10/7/1997 - |
| 20-02-302-002-0000 20-02-313-064-0000 | 4309 S ELLIS AVE | Owned by City - Owned by City - | B3-3 RT-4 | 4 KENWOOD | Verified Verified | 9/26/1991 - |
| 20-02-313-064-0000 | 4515 S ELLIS AVE 817 E 40TH ST | | C1-3 | 4 KENWOOD 4 OAKLAND | Unverified | 5/12/1982 - |
| 20-02-105-012-0000 | 4010 S DREXEL BLVD | Owned by City - Owned by City - | RM-5 | 4 OAKLAND | Unverified | |
| 20-02-103-013-0000 | 4519 S COTTAGE GROVE AVE | Owned by City - | B1-5 | 4 KENWOOD | Unverified | |
| 20-03-214-031-0000 | 612 E BOWEN AVE | Owned by City - | RT-4 | 4 GRAND BOULEVARD | Unverified | |
| 20-03-224-051-0000 | 620 E 43RD ST | Owned by City - | RT-4 | 4 GRAND BOULEVARD | Unverified | _ |
| 20-02-400-011-0000 | 4337 S LAKE PARK AVE | Owned by City - | B3-3 | 4 KENWOOD | Unverified | _ |
| 20-02-305-002-0000 | 4421 S COTTAGE GROVE AVE | Owned by City - | B1-1 | 4 KENWOOD | Unverified | |
| 20-03-219-009-0000 | 4151 S LANGLEY AVE | Owned by City - | RT-4 | 4 GRAND BOULEVARD | Unverified | |
| 20-03-219-026-0000 | 708 E 42ND ST | Owned by City - | RT-4 | 4 GRAND BOULEVARD | Unverified | |
| 20-02-307-059-0000 | 4448 S BERKELEY AVE | Owned by City - | RT-4 | 4 KENWOOD | Verified | 9/25/1989 - |
| 20-02-113-020-0000 | 4135 S DREXEL BLVD | Owned by City - | RM-5 | 4 OAKLAND | Unverified | - |
| 17-34-410-032-0000 | 3622 S LAKE PARK AVE | Owned by City - | RM-5 | 4 OAKLAND | Unverified | - |
| 20-02-119-009-0000 | 817 E 42ND PL | Owned by City - | RM-5 | 4 OAKLAND | Unverified | - |
| 17-35-101-010-0000 20-03-402-036-0000 | 753 E 37TH ST 548 E 44TH ST | Owned by City - Owned by City - | RM-5 RT-4 | 4 OAKLAND 4 GRAND BOULEVARD | Unverified Verified | 1/13/1995 - |
| 20-03-223-027-0000 | 542 E 43RD ST | Owned by City - | RT-4 | 4 GRAND BOULEVARD | Unverified | 1/13/1393 |
| 20-10-203-006-0000 | 621 E 47TH ST | Owned by City - | B1-1 | 4 GRAND BOULEVARD | Unverified | - |
| 20-10-218-010-0000 | 4935 S FORRESTVILLE AVE | Owned by City - | RM-5 | 4 GRAND BOULEVARD | Unverified | _ |
| 20-10-230-007-0000 | 558 E 51ST ST | Owned by City - | PD 141 | 4 GRAND BOULEVARD | Unverified | |
| 20-11-100-015-0000 | 4727 S COTTAGE GROVE AVE | Owned by City - | B1-1 | 4 KENWOOD | Unverified | |
| 20-11-100-018-0000 | 4743 S COTTAGE GROVE AVE | Owned by City - | RM-5 | 4 KENWOOD | Unverified | |
| 20-03-210-055-0000 | 620 E 41ST ST | Owned by City - | RT-4 | 4 GRAND BOULEVARD | Unverified | |
| 20-02-311-014-0000 | 4516 S DREXEL BLVD | Owned by City - | RM-5 | 4 KENWOOD | Partially Verified | 5/16/2007 - |
| 17-35-104-023-0000 | 3903 S LAKE PARK AVE 4605 S CHAMPLAIN AVE | Owned by City - | RM-5 | 4 OAKLAND | , | - |
| 20-03-426-003-0000 20-03-426-025-0000 | 4620 S LANGLEY AVE | Owned by City - | RT-4 RT-4 | 4 GRAND BOULEVARD 4 GRAND BOULEVARD | Unverified Unverified | - |
| 20-03-420-023-0000 | 3927 S VINCENNES AVE | Owned by City - Owned by City - | RM-5 | 4 GRAND BOULEVARD | Unverified | |
| 20-03-420-016-0000 | 4547 S EVANS AVE | Owned by City - | RT-4 | 4 GRAND BOULEVARD | Unverified | _ |
| 20-03-425-014-0000 | 4608 S CHAMPLAIN AVE | Owned by City - | RT-4 | 4 GRAND BOULEVARD | Verified | 2/3/1975 - |
| 17-35-101-022-0000 | 3737 S ELLIS AVE | Owned by City - | RM-5 | 4 OAKLAND | Verified | 2/21/1997 - |
| 20-02-313-062-0000 | 4515 S ELLIS AVE | Owned by City - | RT-4 | 4 KENWOOD | Verified | 5/12/1982 - |
| 20-10-218-034-0000 | 4954 S ST LAWRENCE AVE | Owned by City - | RM-5 | 4 GRAND BOULEVARD | Verified | 10/27/1976 - |
| 20-03-426-006-0000 | 4609 S CHAMPLAIN AVE | Owned by City - | RT-4 | 4 GRAND BOULEVARD | Verified | 10/27/1981 - |
| 17-35-101-008-0000 | 749 E 37TH ST | Owned by City - | RM-5 | 4 OAKLAND | Verified | 8/6/2008 - |
| 20-02-106-015-0000 | 851 E 40TH ST | Owned by City - | RM-5 | 4 OAKLAND | Partially Verified | - |
| 20-02-103-030-0000 | 3962 S LAKE PARK AVE | Owned by City - | RM-5 | 4 OAKLAND | Unverified | - |
| 20-02-308-039-0000 | 4444 S GREENWOOD AVE | Owned by City - | RT-4 | 4 KENWOOD | Unverified | - |
| 20-02-307-067-0000 | 4466 S BERKELEY AVE 535 E 42ND PL | Owned by City - Owned by City - | RT-4 RT-4 | 4 KENWOOD 4 GRAND BOULEVARD | Unverified Unverified | - |
| 20-03-223-015-0000 20-02-117-017-0000 | 4155 S BERKELEY AVE | Owned by City - Owned by City - | R1-4 RM-5 | 4 OAKLAND | Unverified | - |
| 20-02-117-017-0000 | 4166 S LAKE PARK AVE | Owned by City - | RM-5 | 4 OAKLAND | Unverified | - |
| 20-02-303-028-0000 | 4308 S GREENWOOD AVE | Owned by City - | RM-5 | 4 KENWOOD | Unverified | _ |
| | 3709 S ELLIS AVE | Owned by City - | RM-5 | 4 OAKLAND | Unverified | _ |
| 17-35-101-005-0000 | | | RT-4 | 4 GRAND BOULEVARD | Unverified | |
| 20-03-223-035-0000 | 4246 S ST LAWRENCE AVE | Owned by City - | | T GIVIND DOOLL TIME | Onvermed | |
| | | Owned by City - | B1-1 | 4 GRAND BOULEVARD | Unverified | - |
| 20-03-223-035-0000 20-10-203-001-0000 20-10-203-003-0000 | 4246 S ST LAWRENCE AVE 601 E 47TH ST 609 E 47TH ST | Owned by City - Owned by City - | B1-1 B1-1 | 4 GRAND BOULEVARD 4 GRAND BOULEVARD | Unverified Unverified | |
| 20-03-223-035-0000 20-10-203-001-0000 20-10-203-003-0000 20-11-100-021-0000 | 4246 S ST LAWRENCE AVE 601 E 47TH ST 609 E 47TH ST 4759 S COTTAGE GROVE AVE | Owned by City - Owned by City - Owned by City - | B1-1 B1-1 RM-5 | 4 GRAND BOULEVARD 4 GRAND BOULEVARD 4 KENWOOD | Unverified Unverified Unverified | |
| 20-03-223-035-0000 20-10-203-001-0000 20-10-203-003-0000 | 4246 S ST LAWRENCE AVE 601 E 47TH ST 609 E 47TH ST | Owned by City - Owned by City - | B1-1 B1-1 | 4 GRAND BOULEVARD 4 GRAND BOULEVARD | Unverified Unverified | |

| 20-03-405-005-0000 | 4317 S LANGLEY AVE | Owned by City | - | RT-4 | 4 GRAND BOULEVARD | Unverified | - |
|------------------------------------------|-----------------------------------------------------|--------------------------------|---|--------------|--------------------------------|------------------------------------------|--------------|
| 20-03-426-035-0000 | 634 E 47TH ST | Owned by City | - | B1-1 | 4 GRAND BOULEVARD | Partially Verified | 5/18/1999 - |
| 20-03-427-028-0000 | 4636 S EVANS AVE | Owned by City | - | RT-4 | 4 GRAND BOULEVARD | Verified | 3/31/1999 - |
| 20-03-419-035-0000 | 658 E 46TH ST | Owned by City | - | RT-4 | 4 GRAND BOULEVARD | Unverified | - |
| 20-03-226-054-0000 | 700 E 43RD ST | Owned by City | - | RT-4 | 4 GRAND BOULEVARD | Unverified | - |
| 20-03-202-004-0000 | 714 E PERSHING RD | Owned by City | - | PD 840 | 4 OAKLAND | Partially Verified | - |
| 20-02-313-063-0000 | 4515 S ELLIS AVE | Owned by City | - | RT-4 | 4 KENWOOD | Verified | 5/12/1982 - |
| 17-35-104-004-0000 | 3835 S LAKE PARK AVE | Owned by City | - | RM-5 | 4 OAKLAND | Unverified | - |
| 17-35-104-005-0000 | 3839 S LAKE PARK AVE | Owned by City | - | RM-5 | 4 OAKLAND | Unverified | - |
| 20-02-106-014-0000 | 849 E 40TH ST | Owned by City | - | RM-5 | 4 OAKLAND | Verified | 11/23/1981 - |
| 20-03-224-035-0000 | 4210 S CHAMPLAIN AVE | Owned by City | - | RT-4 | 4 GRAND BOULEVARD | Unverified | - |
| 20-03-224-037-0000 | 4216 S CHAMPLAIN AVE | Owned by City | - | RT-4 | 4 GRAND BOULEVARD | Unverified | - |
| 20-02-300-009-0000 | 4325 S COTTAGE GROVE AVE | Owned by City | - | B1-1 | 4 KENWOOD | Unverified | - |
| 17-34-312-080-0000 | 3648 S DR MARTIN LUTHER KING JR DR | Owned by City | - | RM-5 | 4 DOUGLAS | Unverified | - |
| 20-03-218-030-0000 | 604 E 42ND ST | Owned by City | - | RT-4 | 4 GRAND BOULEVARD | Unverified | - |
| 20-03-406-024-0000 | 738 E 44TH ST | Owned by City | - | RT-4 | 4 GRAND BOULEVARD | Unverified | _ |
| 20-02-113-021-0000 | 4139 S DREXEL BLVD | Owned by City | - | RM-5 | 4 OAKLAND | Unverified | _ |
| 20-02-113-023-0000 | 4133 S DREXEL BLVD | Owned by City | - | RM-5 | 4 OAKLAND | Unverified | _ |
| 20-03-211-021-0000 | 751 E 40TH ST | Owned by City | _ | RM-5 | 4 GRAND BOULEVARD | Unverified | |
| 20-03-403-014-0000 | 4339 S ST LAWRENCE AVE | Owned by City | _ | RT-4 | 4 GRAND BOULEVARD | Verified | 6/30/1999 - |
| 17-35-101-004-0000 | 3707 S ELLIS AVE | Owned by City | _ | RM-5 | 4 OAKLAND | Unverified | - |
| 17-35-101-017-0000 | 3725 S ELLIS AVE | Owned by City | - | RM-5 | 4 OAKLAND | Unverified | _ |
| 20-03-223-030-0000 | 4236 S ST LAWRENCE AVE | Owned by City | - | RT-4 | 4 GRAND BOULEVARD | Unverified | _ |
| 17-35-101-025-0000 | 3743 S ELLIS AVE | Owned by City | - | RM-5 | 4 OAKLAND | Unverified | _ |
| 20-10-203-002-0000 | 607 E 47TH ST | Owned by City | _ | B1-1 | 4 GRAND BOULEVARD | Unverified | |
| 20-10-203-018-0000 | 4749 S ST LAWRENCE AVE | Owned by City | _ | RM-5 | 4 GRAND BOULEVARD | Unverified | _ |
| 20-10-218-001-0000 | 4903 S FORRESTVILLE AVE | Owned by City | _ | RM-5 | 4 GRAND BOULEVARD | Unverified | |
| 20-11-216-003-0000 | 4720 S LAKE PARK AVE | Owned by City | _ | PD 62 | 4 KENWOOD | Unverified | |
| 20-10-226-038-0000 | 730 E 50TH PL | Owned by City | - | RM-5 | 4 GRAND BOULEVARD | Unverified | _ |
| 20-10-212-001-0000 | 4801 S CHAMPLAIN AVE | Owned by City | _ | RM-5 | 4 GRAND BOULEVARD | Unverified | |
| 20-10-213-032-0000 | 4828 S EVANS AVE | Owned by City | _ | RM-5 | 4 GRAND BOULEVARD | Unverified | _ |
| 20-10-214-004-0000 | 4810 S COTTAGE GROVE AVE | Owned by City | _ | C2-3 | 4 GRAND BOULEVARD | Unverified | _ |
| 20-10-214-031-0000 | 4834 S COTTAGE GROVE AVE | Owned by City | _ | C2-3 | 4 GRAND BOULEVARD | Unverified | _ |
| 17-35-104-022-0000 | 914 E OAKWOOD BLVD | Owned by City | _ | B3-3 | 4 OAKLAND | Unverified | |
| 20-03-425-030-0000 | 610 E 47TH ST | Owned by City | _ | B1-1 | 4 GRAND BOULEVARD | Unverified | |
| 20-03-426-020-0000 | 4600 S LANGLEY AVE | Owned by City | _ | RT-4 | 4 GRAND BOULEVARD | Unverified | |
| 20-03-426-021-0000 | 4604 S LANGLEY AVE | Owned by City | - | RT-4 | 4 GRAND BOULEVARD | Unverified | |
| 20-03-225-040-0000 | 4238 S LANGLEY AVE | Owned by City | | RT-4 | 4 GRAND BOULEVARD | Verified | 7/21/1999 - |
| 20-03-226-015-0000 | 4243 S LANGLEY AVE | | - | RT-4 | 4 GRAND BOULEVARD | Unverified | 7/21/1333 - |
| 20-03-220-013-0000 | 4515 S ELLIS AVE | Owned by City Owned by City | - | RT-4 | 4 KENWOOD | Verified | 5/12/1982 - |
| | 22 W VAN BUREN ST | | - | | 4 LOOP | | 3/12/1302 - |
| 17-16-235-007-0000 | | Owned by City | - | DX-16 | | Unverified | - |
| 17-16-247-064-0000 | 544 S STATE ST | Owned by City | - | PD 908 | 4 LOOP | Unverified | - |
| 17-34-121-077-0000 | 3401 S PRAIRIE AVE | Owned by City | - | RT-4 | 4 DOUGLAS | Unverified | - |
| 20-03-225-002-0000 | 4209 S CHAMPLAIN AVE | Owned by City | - | POS-2 | 4 GRAND BOULEVARD | Unverified | - |
| 20-03-225-005-0000 | 4215 S CHAMPLAIN AVE | Owned by City | - | RT-4 | 4 GRAND BOULEVARD | Unverified | - |
| 20-02-307-018-0000 | 4435 S ELLIS AVE | Owned by City | - | RT-4 | 4 KENWOOD | Unverified | - |
| 20-02-113-027-0000 | 4149 S DREXEL BLVD | Owned by City | - | RM-5 | 4 OAKLAND | Unverified | - |
| 20-03-223-020-0000 | 524 E 43RD ST 4116 S LAKE PARK AVE | Owned by City | - | RT-4 RM-5 | 4 GRAND BOULEVARD | Unverified Unverified | - |
| 20-02-117-024-0000 | | Owned by City | - | | 4 OAKLAND | | - |
| 17-35-101-009-0000 17-35-101-023-0000 | 751 E 37TH ST 3739 S ELLIS AVE | Owned by City Owned by City | - | RM-5 RM-5 | 4 OAKLAND 4 OAKLAND | Unverified Unverified | - |
| | | | - | | | | - |
| 20-10-218-006-0000 | 4917 S FORRESTVILLE AVE | Owned by City | - | RM-5 | 4 GRAND BOULEVARD | Unverified | - |
| 20-11-216-002-0000 | 4710 S LAKE PARK AVE | Owned by City | - | PD 62 | 4 KENWOOD | Unverified | - |
| 20-11-100-019-0000 20-10-217-047-0000 | 4755 S COTTAGE GROVE AVE 4958 S FORRESTVILLE AVE | Owned by City | - | RM-5 RM-5 | 4 KENWOOD 4 GRAND BOULEVARD | Unverified | - |
| | | Owned by City | - | | | Partially Verified | - |
| 20-10-203-005-0000 | 615 E 47TH ST | Owned by City | - | B1-1 | 4 GRAND BOULEVARD | Unverified | - |
| 20-03-217-018-0000 | 541 E BOWEN AVE | Owned by City | - | RT-4 | 4 GRAND BOULEVARD | Partially Verified | - |
| 20-03-217-029-0000 | 4125 S VINCENNES AVE | Owned by City | - | RT-4 | 4 GRAND BOULEVARD | Unverified | |
| 20-03-420-017-0000 | 4549 S EVANS AVE | Owned by City | - | RT-4 | 4 GRAND BOULEVARD | Partially Verified | - |
| 20-10-203-007-0000 17-35-104-013-0000 | 4715 S ST LAWRENCE AVE 3903 S LAKE PARK AVE | Owned by City | - | RM-5 | 4 GRAND BOULEVARD | Partially Verified | - |
| | | Owned by City | - | RM-5 | 4 OAKLAND | Partially Verified | - |
| 20-11-216-005-0000 | 4740 S LAKE PARK AVE | Owned by City | - | RM-5 | 4 KENWOOD 4 GRAND BOULEVARD | Partially Verified Partially Verified | - |
| 20-03-219-008-0000 | 4149 S LANGLEY AVE 4945 S ST LAWRENCE AVE | Owned by City | - | RT-4 | 4 GRAND BOULEVARD | Partially Verified | - |
| 20-10-218-013-0000 20-03-202-015-0000 | 3925 S LANGLEY AVE | Owned by City | - | RM-5 RM-5 | 4 GRAND BOULEVARD | Partially Verified | - |
| | | Owned by City | - | | 4 GRAND BOULEVARD | , | - |
| 20-10-211-013-0000 20-03-224-015-0000 | 4835 S ST LAWRENCE AVE 4231 S ST LAWRENCE AVE | Owned by City Owned by City | - | RM-5 RT-4 | 4 GRAND BOULEVARD | Partially Verified Partially Verified | |
| 20-10-218-019-0000 | 4908 S ST LAWRENCE AVE | Owned by City | - | RM-5 | 4 GRAND BOULEVARD | Partially Verified | |
| 20-10-218-019-0000 | 1010 E 42ND PL | Owned by City | - | RM-5 | 4 OAKLAND | Partially Verified | |
| 20-03-223-034-0000 | 4244 S ST LAWRENCE AVE | Owned by City | - | RT-4 | 4 GRAND BOULEVARD | Partially Verified | |
| 20-03-223-034-0000 | 938 E 41ST ST | Owned by City | | B3-3 | 4 OAKLAND | Partially Verified | |
| 20-02-105-001-0000 | 4001 S COTTAGE GROVE AVE | Owned by City | _ | C1-3 | 4 OAKLAND | Partially Verified | _ |
| 20-10-203-012-0000 | 4729 S ST LAWRENCE AVE | Owned by City | _ | RM-5 | 4 GRAND BOULEVARD | Partially Verified | _ |
| 20-03-224-027-0000 | 613 E 42ND ST | Owned by City | _ | RT-4 | 4 GRAND BOULEVARD | Unverified | - |
| 20-03-405-008-0000 | 4323 S LANGLEY AVE | Owned by City | _ | RT-4 | 4 GRAND BOULEVARD | Partially Verified | _ |
| 20-03-223-033-0000 | 4242 S ST LAWRENCE AVE | Owned by City | _ | RT-4 | 4 GRAND BOULEVARD | Partially Verified | _ |
| 20-10-210-035-0000 | 4858 S ST LAWRENCE AVE | Owned by City | _ | RM-5 | 4 GRAND BOULEVARD | Unverified | _ |
| 20-10-210-033-0000 | 4324 S LANGLEY AVE | Owned by City | _ | RT-4 | 4 GRAND BOULEVARD | Partially Verified | - |
| 20-03-419-054-0000 | 4550 S EVANS AVE | Owned by City | _ | RT-4 | 4 GRAND BOULEVARD | Partially Verified | |
| 20-02-401-021-0000 | 4401 S OAKENWALD AVE | Owned by City | _ | RM-5 | 4 KENWOOD | Partially Verified | |
| 20-10-203-015-0000 | 4739 S ST LAWRENCE AVE | Owned by City | _ | RM-5 | 4 GRAND BOULEVARD | Partially Verified | |
| 20-03-425-028-0000 | 606 E 47TH ST | Owned by City | _ | B1-1 | 4 GRAND BOULEVARD | Unverified | _ |
| 17-35-103-005-0000 | 861 E PERSHING RD | Owned by City | _ | RM-5 | 4 OAKLAND | Partially Verified | _ |
| 20-02-106-038-0000 | 4062 S ELLIS AVE | Owned by City | _ | B3-3 | 4 OAKLAND | Partially Verified | _ |
| 20-03-405-007-0000 | 4321 S LANGLEY AVE | Owned by City | _ | RT-4 | 4 GRAND BOULEVARD | Partially Verified | _ |
| 20-10-217-029-0000 | 4918 S FORRESTVILLE AVE | Owned by City | | RM-5 | 4 GRAND BOULEVARD | Partially Verified | _ |
| 20-02-303-026-0000 | 4300 S GREENWOOD AVE | Owned by City | - | B3-3 | 4 KENWOOD | Partially Verified | - |
| 20-03-227-031-0000 | 4232 S COTTAGE GROVE AVE | Owned by City | - | C1-3 | 4 GRAND BOULEVARD | Partially Verified | - |
| 20-03-427-001-0000 | 4601 S LANGLEY AVE | Owned by City | - | RT-4 | 4 GRAND BOULEVARD | Partially Verified | - |
| 20-03-211-028-0000 | 4008 S COTTAGE GROVE AVE | Owned by City | - | C1-3 | 4 GRAND BOULEVARD | Partially Verified | - |
| 20-03-425-013-0000 | 4604 S CHAMPLAIN AVE | Owned by City | - | RT-4 | 4 GRAND BOULEVARD | Partially Verified | - |
| 20-02-113-024-0000 | 4137 S DREXEL BLVD | Owned by City | - | RM-5 | 4 OAKLAND | Partially Verified | _ |
| 20-03-426-041-0000 | 4601 S CHAMPLAIN AVE | Owned by City | - | RT-4 | 4 GRAND BOULEVARD | Partially Verified | _ |
| 17-34-410-026-0000 | 3608 S LAKE PARK AVE | Owned by City | - | RM-5 | 4 OAKLAND | Partially Verified | - |
| 20-10-211-012-0000 | 4831 S ST LAWRENCE AVE | Owned by City | - | RM-5 | 4 GRAND BOULEVARD | Partially Verified | - |
| 20-03-219-007-0000 | 4147 S LANGLEY AVE | Owned by City | - | RT-4 | 4 GRAND BOULEVARD | Partially Verified | _ |
| 17-35-103-003-0000 | 859 E PERSHING RD | Owned by City | - | RM-5 | 4 OAKLAND | Partially Verified | _ |
| 17-35-101-087-0000 | 3852 S LAKE PARK AVE | Owned by City | - | RM-5 | 4 OAKLAND | Partially Verified | _ |
| 20-03-425-026-0000 | 4645 S ST LAWRENCE AVE | Owned by City | - | B1-1 | 4 GRAND BOULEVARD | Partially Verified | _ |
| 20-03-405-009-0000 | 4327 S LANGLEY AVE | Owned by City | - | RT-4 | 4 GRAND BOULEVARD | Partially Verified | - |
| 20-03-217-033-0000 | 4143 S VINCENNES AVE | Owned by City | - | RT-4 | 4 GRAND BOULEVARD | Unverified | - |
| | | | | | | | |
| | | | | | | | |

| 20-03-405-017-0000 | | | | | | |
|--------------------------------------------------------------------------------------------------------------------------------------------------------------------------------------------------------------------------------------------------------------------------------------------------------------------------------------------------------------------------------------------------------------------------------------------------------------------------------------------------------------------------------------------------------------------------------------------------------------------------------------------------------------------------------------------------------------------------------------------------------------------------------------------------------------------------------------------------------------------------------------------------------------------------------------------------------------------------------------------------------------------------------------------------------------------------------------------------------------------------------------------------------------------------------------------------------------------------------------------------------------------------------------------------------------------------------|-------------------------------------------------------------------------------------------------------------------------------------------------------------------------------------------------------------------------------------------------------------------------------------------------------------------------------------------------------------------------------------------------------------------------------------------------------------------------------------------------------------------------------------------------------------------------------------------------------------------------------------------------------------------------------------------------------------------------------------------------------------------------------------------------------------------------------------------------------------------------------------------------------------------------------------------------------------------------------------------------------------------------------------------------------------------------------------------------------------------------------------------------------------------------------------------------------------------------------------------------------------------------------------------------------------------------------------------------------------------------------------------------------------------------------------------------------------------------------------------------------------------------------------------------------------------------------------------------------------------------------------------------------------------------------------------------------------------------------------------------------------------------------------------------------------------------------------------------------------------------------------------------------------------------------------------------------------------------------------------------------------------------------------------------------------------------------------------------------------------------------|---------------------------------------------------------------------------------------------------------------------------------------------------------------------------------------------------------------------------------------------------------------------------------------------------------------------------------------------------------------------------------------------------------------------------------------------------------------------------------------------------------------------------------------------------------------------------------------------------------------------------------------------------------------------------------------------------------------------------------------------------------------------------------------------------------------------------------------------------------------------------------------------------------------------------------------------------------------------------------------------------------------------------------------------------------------------------------------------------------------------------------------------------------------------------------------------------------------------------------------------------------------------------------------------------------------------------|--------------------------------------------------------------------------------------------------------------------------------------------------------------------------------------------------------------------------------------------------------------------------------------------------------------------------------------------------------------------------------------------------------------------------------------------------------------------------------------------------------------------------------------------------------------------------------------------------------------------------------------------------------------------------------------------------------------------------------------------------------------------------------------------------------------------------------------------------------------------------------------------------------------------------------------------------------------------------------------------------------------------------------------------------------------------------------------------------------------------------------------------------------------------------------------------------------------------------------------------------------------------------------------------------------------------------------------------------------------------------------------------------------------------------------------------------------------------------------------------------------------------------------------------------------------------------------------------------------------------------------------------------------------------------------------------------------------------------------------------------------------------------------------------------------------------------------------------------------------------------------------------------------------------------------------------------------------------------------------------------------------------------------------------------------------------------------------------------------------------------------|--------------------------------------------------------------------------------------------------------------------------------------------------------------------------------------------------------------------------------------------------------------------------------------------------------------------------------------------------------------------------------------------------------------------------------------------------------------------------------------------------------------------------------------------------------------------------------------------------------------------------------------------------------------------------------------------------------------------------------------------------------------------------------------------------------------------------------------------------------------------------------------------------------------------------------------------------------------------------------------------------------------------------------------------------------------------------------------------------------------------------------------------------------------------------------------------------------------------------------------------------------------------------------------------------------------------------------------------------------------------------------------------------------------------------------------------------------------------------------------------------------------------------------------------------------------------------------------------------------------------------------------------------------------------------------------------------------------------------------------------------------------------------------------------------------------------------------------------------------------------------------------------------------------------------------------------------------------------------------------------------------------------------------------------------------------------------------------------------------------------------------|--------------------------------------------------------------------------------------------------------------------------------------------------------------------------------------------------------------------------------------------------------------------------------------------------------------------------------------------------------------------------------------------------------------------------------------------------------------------------------------------------------------------------------------------------------------------------------------------------------------------------------------------------------------------------------------------------------------------------------------------------------------------------------------------------------------------------------------------------------------------------------------------------------------------------------------------------------------------------------------------------------------------------------------------------------------------------------------------------------------------------------------------------------------------------------------------------------------------------------------------------------------------------------------------------------------------------------------------------------------------------------------------------------------------------------------------------------------------------------------------------------------------------------------------------------------------------------------------------------------------------------------------------------------------------------------------------------------------------------------------------------------------------------------------------------------------------------------------------------------------------------------------------------------------------------------------------------------------------------------------------------------------------------------------------------------------------------------------------------------------------------|-------------------------------------------------------------------------------------------------------|
| | 4343 S LANGLEY AVE | Owned by City | - RT-4 | 4 GRAND BOULEVARD | Partially Verified - | - |
| 20-03-425-008-0000 | 4633 S ST LAWRENCE AVE | , , | - RM-5 | 4 GRAND BOULEVARD | Partially Verified - | - |
| 20-02-103-032-0000 | 3974 S LAKE PARK AVE | , , | - RM-5 | 4 OAKLAND | Partially Verified - | - |
| 20-03-223-038-0000 | 4256 S ST LAWRENCE AVE | | - RT-4 | 4 GRAND BOULEVARD | Partially Verified - | - |
| 20-02-107-040-0000 | 4080 S LAKE PARK AVE | Owned by City | - RM-5 - RT-4 | 4 OAKLAND | Partially Verified - | - |
| 20-03-215-021-0000 20-02-311-006-0000 | 741 E 41ST ST 4543 S COTTAGE GROVE AVE | Owned by City Owned by City | - R1-4 | 4 GRAND BOULEVARD 4 KENWOOD | Partially Verified - Partially Verified - | - |
| 20-03-217-032-0000 | 4141 S VINCENNES AVE | | - RT-4 | 4 GRAND BOULEVARD | Unverified - | - |
| 20-10-204-003-0000 | 647 E 47TH ST | Owned by City | - B1-1 | 4 GRAND BOULEVARD | Partially Verified - | = |
| 20-11-216-001-0000 | 4700 S LAKE PARK AVE | | - PD 62 | 4 KENWOOD | Partially Verified - | - |
| 20-03-217-031-0000 | 4139 S VINCENNES AVE | Owned by City | - RT-4 | 4 GRAND BOULEVARD | Unverified - | - |
| 20-10-231-001-0000 | 601 E 50TH PL | Owned by City | - RM-5 | 4 GRAND BOULEVARD | Partially Verified - | - |
| 20-03-219-006-0000 | 4145 S LANGLEY AVE | Owned by City | - RT-4 | 4 GRAND BOULEVARD | Partially Verified - | - |
| 20-10-204-031-0000 | 4720 S LANGLEY AVE | Owned by City | - RM-5 | 4 GRAND BOULEVARD | Unverified - | - |
| 20-03-215-020-0000 | 735 E 41ST ST | Owned by City Owned by City | - RT-4 - RT-4 | 4 GRAND BOULEVARD 4 GRAND BOULEVARD | Partially Verified - | - |
| 20-03-225-035-0000 20-02-119-013-0000 | 4222 S LANGLEY AVE 827 E 42ND PL | | - RM-5 | 4 OAKLAND | Partially Verified - Partially Verified - | - |
| 20-03-420-021-0000 | 714 E 46TH ST | Owned by City | - RT-4 | 4 GRAND BOULEVARD | Partially Verified - | _ |
| 20-03-420-010-0000 | 4531 S EVANS AVE | Owned by City | - RT-4 | 4 GRAND BOULEVARD | Partially Verified - | - |
| 20-03-405-015-0000 | 4339 S LANGLEY AVE | Owned by City | - RT-4 | 4 GRAND BOULEVARD | Partially Verified - | - |
| 20-02-103-005-0000 | 3938 S ELLIS AVE | Owned by City | - RM-5 | 4 OAKLAND | Partially Verified - | - |
| 17-34-410-030-0000 | 3612 S LAKE PARK AVE | Owned by City | - RM-5 | 4 OAKLAND | Unverified - | - |
| 20-02-304-043-0000 | 1130 E 44TH ST | Owned by City | - RM-5 | 4 KENWOOD | Partially Verified - | - |
| 20-10-210-025-0000 | 4822 S ST LAWRENCE AVE | , , | - RM-5 | 4 GRAND BOULEVARD | Partially Verified - | - |
| 20-10-217-030-0000 17-35-104-025-0000 | 4930 S FORRESTVILLE AVE 3821 S LAKE PARK AVE | Owned by City Owned by City | - RM-5 | 4 GRAND BOULEVARD 4 OAKLAND | Partially Verified - Unverified - | - |
| 20-03-219-003-0000 | 4139 S LANGLEY AVE | Owned by City | - RT-4 | 4 GRAND BOULEVARD | Partially Verified - | - |
| 20-03-224-034-0000 | 627 E 42ND ST | Owned by City | - RT-4 | 4 GRAND BOULEVARD | Unverified - | _ |
| 17-35-101-083-0000 | 3844 S LAKE PARK AVE | | - RM-5 | 4 OAKLAND | Partially Verified - | - |
| 20-03-215-022-0000 | 743 E 41ST ST | Owned by City | - RT-4 | 4 GRAND BOULEVARD | Partially Verified - | - |
| 20-03-223-001-0000 | 4235 S VINCENNES AVE | Owned by City | - RM-5 | 4 GRAND BOULEVARD | Partially Verified - | - |
| 20-03-425-029-0000 | 608 E 47TH ST | Owned by City | - B1-1 | 4 GRAND BOULEVARD | Partially Verified - | - |
| 20-02-116-009-0000 | 1008 E 42ND PL | Owned by City | - RM-5 | 4 OAKLAND | Partially Verified - | - |
| 20-03-224-013-0000 | 4225 S ST LAWRENCE AVE | Owned by City | - RT-4 | 4 GRAND BOULEVARD | Partially Verified - | - |
| 20-02-404-061-0000 | 4546 S OAKENWALD AVE | Owned by City | - RM-5 | 4 KENWOOD | Partially Verified - | - |
| 17-35-103-009-0000 | 3916 S LAKE PARK AVE | | - B3-3 | 4 OAKLAND | Partially Verified - | - |
| 20-02-311-003-0000 | 4525 S COTTAGE GROVE AVE | | - B1-5 | 4 KENWOOD | Partially Verified - | - |
| 20-03-425-010-0000 | 4637 S ST LAWRENCE AVE | Owned by City | - RM-5 | 4 GRAND BOULEVARD | Partially Verified - | - |
| 17-35-104-026-0000 | 3823 S LAKE PARK AVE | Owned by City | - RM-5 | 4 OAKLAND | Unverified - | - |
| 20-03-405-016-0000 | 4341 S LANGLEY AVE 4235 S ST LAWRENCE AVE | Owned by City | - RT-4 - RT-4 | 4 GRAND BOULEVARD | Partially Verified - | - |
| 20-03-224-017-0000 20-03-223-028-0000 | 4235 5 51 LAWRENCE AVE 544 E 43RD ST | | - RT-4 | 4 GRAND BOULEVARD 4 GRAND BOULEVARD | Unverified - Partially Verified - | - |
| 20-10-211-003-0000 | 4811 S ST LAWRENCE AVE | Owned by City | - RM-5 | 4 GRAND BOULEVARD | Partially Verified - | - |
| 20-03-428-027-0000 | 732 E 47TH ST | | - B1-1 | 4 GRAND BOULEVARD | Partially Verified - | _ |
| 20-10-206-011-0000 | 4733 S EVANS AVE | | - PD 109 | | Partially Verified - | _ |
| 20-02-106-028-0000 | 4018 S ELLIS AVE | Owned by City | - RM-5 | 4 OAKLAND | Partially Verified - | - |
| 20-10-210-031-0000 | 4840 S ST LAWRENCE AVE | Owned by City | - RM-5 | 4 GRAND BOULEVARD | Partially Verified - | - |
| 20-03-217-030-0000 | 4137 S VINCENNES AVE | Owned by City | - RT-4 | 4 GRAND BOULEVARD | Unverified - | - |
| 20-02-105-003-0000 | 4015 S COTTAGE GROVE AVE | Owned by City | - C1-3 | 4 OAKLAND | Partially Verified - | - |
| 20-03-224-026-0000 | 611 E 42ND ST | Owned by city | - RT-4 | 4 GRAND BOULEVARD | Unverified - | - |
| 20-03-420-015-0000 | 4543 S EVANS AVE | Owned by City | - RT-4 | 4 GRAND BOULEVARD | Partially Verified - | - |
| 20-03-420-032-0000 | 4544 S COTTAGE GROVE AVE | Owned by city | - B1-1 | 4 GRAND BOULEVARD | Partially Verified - | - |
| 20-02-404-107-0000 | 4435 S LAKE PARK AVE | | - RM-5 | 4 KENWOOD | Partially Verified - | - |
| 20-03-208-004-0000 25-15-321-043-0000 | 709 E OAKWOOD BLVD 1029 S WABASH AVE | Owned by City Owned by City | RM-5 DX-12 | 4 GRAND BOULEVARD 4 LOOP | Partially Verified - Unverified - | - |
| 23-13-321-043-0000 | 3766 S LAKE PARK AVE | | - RM-5 | 4 OAKLAND | Unverified - | - |
| 17-35-101-074-0000 | | | | T OAKLAND | | |
| 17-35-101-074-0000 17-35-103-013-0000 | | | | 4 OAKLAND | Partially Verified - | - |
| 17-35-101-074-0000 17-35-103-013-0000 20-03-419-037-0000 | 868 E OAKWOOD BLVD | Owned by City | - RM-5 | 4 OAKLAND 4 GRAND BOULEVARD | Partially Verified - Partially Verified - | - |
| 17-35-103-013-0000 | | | - RM-5 | | Partially Verified - Partially Verified - Partially Verified - | - |
| 17-35-103-013-0000 20-03-419-037-0000 | 868 E OAKWOOD BLVD 664 E 46TH ST | Owned by City Owned by City Owned by City | - RM-5 - RT-4 | 4 GRAND BOULEVARD | Partially Verified - | - - - |
| 17-35-103-013-0000 20-03-419-037-0000 20-03-201-062-0000 | 868 E OAKWOOD BLVD 664 E 46TH ST 3923 S VINCENNES AVE 709 E BOWEN AVE 2301 S DR MARTIN LUTHER KING JR DR | Owned by City Owned by City Owned by City Owned by City Owned by City | - RM-5 - RT-4 - RM-5 - RT-4 - PD 33: | 4 GRAND BOULEVARD 4 GRAND BOULEVARD 4 GRAND BOULEVARD 4 NEAR SOUTH SIDE | Partially Verified - Partially Verified - Partially Verified - Partially Verified | - - - - 3/25/1983 - |
| 17-35-103-013-0000 20-03-419-037-0000 20-03-201-062-0000 20-03-219-014-0000 17-27-201-006-0000 20-02-113-025-0000 | 868 E OAKWOOD BLVD 664 E 46TH ST 3923 S VINCENNES AVE 709 E BOWEN AVE 2301 S DR MARTIN LUTHER KING JR DR 4141 S DREXEL BLVD | Owned by City Owned by City Owned by City Owned by City Owned by City Owned by City | - RM-5 - RT-4 - RM-5 - RT-4 - PD 33: | 4 GRAND BOULEVARD 4 GRAND BOULEVARD 4 GRAND BOULEVARD 4 NEAR SOUTH SIDE 4 OAKLAND | Partially Verified - Partially Verified - Partially Verified - Partially Verified Partially Verified - | 3/25/1983 - - |
| 17-35-103-013-0000 20-03-419-037-0000 20-03-201-062-0000 20-03-219-014-0000 17-27-201-006-0000 20-02-113-025-0000 17-35-101-075-0000 | 868 E OAKWOOD BLVD 664 E 46TH ST 3923 S VINCENNES AVE 709 E BOWEN AVE 2301 S DR MARTIN LUTHER KING JR DR 4141 S DREXEL BLVD 3800 S LAKE PARK AVE | Owned by City Owned by City Owned by City Owned by City Owned by City Owned by City Owned by City | - RM-5 - RT-4 - RM-5 - RT-4 - PD 33: - RM-5 - RM-5 | 4 GRAND BOULEVARD 4 GRAND BOULEVARD 4 GRAND BOULEVARD 4 NEAR SOUTH SIDE 4 OAKLAND 4 OAKLAND | Partially Verified - Partially Verified - Partially Verified - Partially Verified Partially Verified - Unverified - | 3/25/1983 - - - |
| 17-35-103-013-0000 20-03-419-037-0000 20-03-201-062-0000 20-03-219-014-0000 17-27-201-006-0000 20-02-113-025-0000 17-35-101-075-0000 20-03-427-038-0000 | 868 E OAKWOOD BLVD 664 E 46TH ST 3923 S VINCENNES AVE 709 E BOWEN AVE 2301 S DR MARTIN LUTHER KING JR DR 4141 S DREXEL BLVD 3800 S LAKE PARK AVE 4644 S EVANS AVE | Owned by City Owned by City | - RM-5 - RT-4 - RM-5 - RT-4 - PD 33: - RM-5 - RM-5 - RM-5 | 4 GRAND BOULEVARD 4 GRAND BOULEVARD 4 GRAND BOULEVARD 4 NEAR SOUTH SIDE 4 OAKLAND 4 OAKLAND 4 GRAND BOULEVARD | Partially Verified - Unverified - Partially Verified - | 3/25/1983 - - 3 - - - |
| 17-35-103-013-0000 20-03-419-037-0000 20-03-201-062-0000 20-03-219-014-0000 17-27-201-006-0000 20-02-113-025-0000 17-35-101-075-0000 20-03-427-038-0000 20-03-427-038-0000 | 868 E OAKWOOD BLVD 664 E 46TH ST 3923 S VINCENNES AVE 709 E BOWEN AVE 2301 S DR MARTIN LUTHER KING JR DR 4141 S DREXEL BLVD 3800 S LAKE PARK AVE 4644 S EVANS AVE 706 E 42ND ST | Owned by City | - RM-5 - RT-4 - RM-5 - RT-4 - PD 33: - RM-5 - RM-5 - RM-5 - RM-5 - RM-7 - RM-7 | 4 GRAND BOULEVARD 4 GRAND BOULEVARD 4 GRAND BOULEVARD 4 NEAR SOUTH SIDE 4 OAKLAND 4 OAKLAND 4 GRAND BOULEVARD 4 GRAND BOULEVARD 4 GRAND BOULEVARD | Partially Verified - Unverified - Partially Verified - Unverified - | 3/25/1983 - - - - - |
| 17-35-103-013-0000 20-03-419-037-0000 20-03-201-062-0000 20-03-219-014-0000 17-27-201-006-0000 20-03-219-013-0000 20-03-427-038-0000 20-03-219-025-0000 17-34-410-008-0000 | 868 E OAKWOOD BLVD 664 E 46TH ST 3923 S VINCENNES AVE 709 E BOWEN AVE 2301 S DR MARTIN LUTHER KING JR DR 4141 S DREKEL BLVD 3800 S LAKE PARK AVE 4644 S EVANS AVE 706 E 42ND ST 3615 S ELIUS AVE | Owned by City Owned by City | - RM-5 - RT-4 - RM-5 - RT-4 - PD 33: - RM-5 | 4 GRAND BOULEVARD 4 GRAND BOULEVARD 4 GRAND BOULEVARD 5 HEAR SOUTH SIDE 5 OAKLAND 6 OAKLAND 6 GRAND BOULEVARD 6 GRAND BOULEVARD 7 OAKLAND 7 OAKLAND 7 OAKLAND | Partially Verified - Unverified - Partially Verified - Unverified - Partially Verified - Partially Verified - | 3/25/1983 - - - - - - - - |
| 17-35-103-013-0000 20-03-419-037-0000 20-03-210-062-0000 20-03-219-014-0000 17-27-201-006-0000 20-03-213-025-0000 17-35-101-075-0000 20-03-427-038-0000 20-03-219-025-0000 17-34-410-008-0000 20-03-404-041-0000 | 868 E OAKWOOD BLVD 664 E 46TH ST 3923 S VINCENNES AVE 709 E BOWEN AVE 2301 S DR MARTIN LUTHER KING JR DR 4141 S DREXEL BLVD 3800 S LAKE PARK AVE 4644 S EVANS AVE 706 E 42ND ST 615 S ELLIS AVE 638 E 44TH ST | Owned by City Owned by City | - RM-5 - RT-4 - RM-5 - RT-4 - PD 33: - RM-5 - RM-5 - RM-5 - RM-5 - RT-4 - RM-5 | 4 GRAND BOULEVARD 4 GRAND BOULEVARD 4 GRAND BOULEVARD 4 NEAR SOUTH SIDE 4 OAKLAND 4 OAKLAND 4 GRAND BOULEVARD | Partially Verified - Unverified - Partially Verified - Partially Verified - Partially Verified - Partially Verified - | 3/25/1983 - - - - - - - - - |
| 17-35-103-013-0000 20-03-419-037-0000 20-03-201-062-0000 20-03-219-014-0000 17-27-201-006-0000 20-03-219-013-0000 20-03-427-038-0000 20-03-219-025-0000 17-34-410-008-0000 | 868 E OAKWOOD BLVD 664 E 46TH ST 3923 S VINCENNES AVE 709 E BOWEN AVE 2301 S DR MARTIN LUTHER KING JR DR 4141 S DREKEL BLVD 3800 S LAKE PARK AVE 4644 S EVANS AVE 706 E 42ND ST 3615 S ELIUS AVE | Owned by City Owned by City | - RM-5 - RT-4 - RM-5 - RT-4 - PD 33: - RM-5 | 4 GRAND BOULEVARD 4 GRAND BOULEVARD 4 GRAND BOULEVARD 4 NEAR SOUTH SIDE 4 OAKLAND 4 OAKLAND 4 GRAND BOULEVARD 4 GRAND BOULEVARD 4 OAKLAND 4 GRAND BOULEVARD 4 GRAND BOULEVARD 4 OAKLAND 4 GRAND BOULEVARD 4 OAKLAND 4 OAKLAND | Partially Verified - Unverified - Partially Verified - Unverified - Partially Verified - Partially Verified - | 3/25/1983 - - - - - - - - |
| 17-35-103-013-0000 20-03-210-62-0000 20-03-219-014-0000 17-27-201-006-0000 20-03-219-014-0000 17-35-101-075-0000 20-03-219-025-0000 17-34-410-008-0000 20-03-219-025-0000 17-34-410-007-0000 | 868 E OAKWOOD BLVD 664 E 46TH ST 3923 S VINCENNES AVE 709 E BOWEN AVE 2301 S DR MARTIN LUTHER KING JR DR 4141 S DREXEL BLVD 3800 S LAKE PARK AVE 4644 S EVANS AVE 706 E 42ND ST 3615 S ELLIS AVE 638 E 44TH ST 3613 S ELLIS AVE | Owned by City | - RM-5 - RT-4 - RM-5 - RT-4 - PD 33 - RM-5 - RM-5 - RM-5 - RM-5 - RT-4 - RM-5 - RM-5 | 4 GRAND BOULEVARD 4 GRAND BOULEVARD 4 GRAND BOULEVARD 4 NEAR SOUTH SIDE 4 OAKLAND 4 OAKLAND 4 GRAND BOULEVARD 4 GRAND BOULEVARD 4 OAKLAND 4 GRAND BOULEVARD 4 GRAND BOULEVARD 4 OAKLAND 4 GRAND BOULEVARD 4 OAKLAND 4 OAKLAND | Partially Verified - Partially Verified - Partially Verified - Partially Verified - Unverified - Partially Verified - Unverified - Partially Verified - | 3/25/1983 - - - - - - - - - - |
| 17-35-103-013-0000 20-03-419-037-0000 20-03-219-016-62-0000 20-03-219-014-0000 17-27-201-006-0000 20-03-103-0000 20-03-427-038-0000 20-03-427-038-0000 17-34-410-008-0000 20-03-404-041-0000 17-34-410-007-0000 17-34-410-007-0000 | 868 E OAKWOOD BLVD 664 E 46TH ST 3923 S VINCENNES AVE 709 E BOWEN AVE 2301 S DR MARTIN LUTHER KING JR DR 4141 S DREKEB BLVD 3800 S LAKE PARK AVE 4644 S EVANS AVE 706 E 42ND ST 3615 S ELLIS AVE 638 E 44TH ST 6313 S ELLIS AVE 2930 S ELLIS AVE | Owned by City | - RM-5 - RT-4 - RM-5 - RT-4 - PD 33 - RM-5 - RM-5 - RM-5 - RM-5 - RM-5 - RT-4 - RM-5 - RT-4 - RM-5 - PD 11: | 4 GRAND BOULEVARD 4 GRAND BOULEVARD 4 GRAND BOULEVARD 7 GRAND BOULEVARD 7 NEAR SOUTH SIDE 7 OAKLAND 7 OAKLAND 7 GRAND BOULEVARD 7 OAKLAND 7 GRAND BOULEVARD 7 GRAND BOULEVARD 7 OAKLAND 7 GRAND BOULEVARD 7 OAKLAND 7 OAKLAND | Partially Verified - Unverified - Partially Verified - Unverified - Partially Verified - Partially Verified - Partially Verified - Partially Verified - Unverified - Unverified - Unverified - | 3/25/1983 - - - - - - - - - - - - - |
| 17-35-103-013-0000 20-03-419-037-0000 20-03-219-016-62-0000 20-03-219-014-0000 17-27-201-006-0000 20-02-113-025-0000 17-35-101-075-0000 20-03-427-038-0000 20-03-427-038-0000 20-03-404-041-0000 17-34-410-008-0000 20-03-404-041-0000 17-27-409-067-0000 20-10-214-032-00000 20-10-211-0033-00000 | 868 E OAKWOOD BLVD 664 E 46TH ST 3923 S VINCENNES AVE 709 E BOWEN AVE 2301 S DR MARTIN LUTHER KING JR DR 4141 S DREKEB LIVD 3800 S LAKE PARK AVE 4644 S EVANS AVE 706 E 42ND ST 3615 S ELLIS AVE 638 E 44TH ST 3613 S ELLIS AVE 2930 S ELLIS AVE 4823 S EVANS AVE 4823 S EVANS AVE 4825 S VINCENNES AVE 4850 S ST LAWRENCE AVE | Owned by City | - RM-5 RT-4 PD 33: RM-5 RM-5 RM-5 RM-5 RM-5 RM-5 RM-5 RM-5 | 4 GRAND BOULEVARD 4 GRAND BOULEVARD 4 GRAND BOULEVARD 7 GRAND BOULEVARD 7 OAKLAND 7 OAKLAND 7 GRAND BOULEVARD 7 GRAND BOULEVARD 7 GRAND BOULEVARD 7 GRAND BOULEVARD 7 OAKLAND 7 GRAND BOULEVARD 7 OAKLAND 7 OAKLAND 7 GRAND BOULEVARD | Partially Verified - Unverified - Partially Verified - Unverified - Unverified - | 3/25/1983 - - - - - - - - - - - - - |
| 17-35-103-013-0000 20-03-419-037-0000 20-03-219-016-02000 17-27-201-006-0000 17-27-201-006-0000 20-03-113-025-0000 17-35-101-075-0000 20-03-427-038-0000 20-03-427-038-0000 17-34-410-008-0000 20-03-404-041-0000 17-34-410-007-0000 17-27-409-067-0000 20-10-214-032-0000 20-03-217-004-0000 20-10-211-003-0000 20-10-211-005-0000 | 868 E OAKWOOD BLVD 664 E 46TH ST 3923 S VINCENNES AVE 709 E BOWEN AVE 2301 S DR MARTIN LUTHER KING JR DR 4141 S DREXEL BLVD 3800 S LAKE PARK AVE 4644 S EVANS AVE 706 E 42ND ST 3615 S ELLIS AVE 638 E 44TH ST 3613 S ELLIS AVE 4823 S EVANS AVE 4823 S S VINCENNES AVE 4850 S ST LAWRENCE AVE 4851 S ST LAWRENCE AVE | Owned by City | - RM-5 - RT-4 - PD 33: - RM-5 - PD 11: - RM-5 - POS-2 - RM-5 - RM-5 - PM-5 - RM-5 | 4 GRAND BOULEVARD 4 GRAND BOULEVARD 4 GRAND BOULEVARD 4 NEAR SOUTH SIDE 4 OAKLAND 4 OAKLAND 4 GRAND BOULEVARD 4 GRAND BOULEVARD 4 GRAND BOULEVARD 4 OAKLAND 6 GRAND BOULEVARD 4 OAKLAND 6 GRAND BOULEVARD 4 OAKLAND 6 GRAND BOULEVARD 4 GRAND BOULEVARD | Partially Verified - Unverified - Partially Verified - | 3/25/1983 - - - - - - - - - - - - - - - - - - - |
| 17-35-103-013-0000 20-03-210-62-0000 20-03-219-014-0000 20-03-219-014-0000 17-27-201-006-0000 20-03-219-013-0000 20-03-219-03-0000 20-03-219-025-0000 17-34-410-008-0000 20-03-219-025-0000 17-34-410-007-0000 17-27-409-067-0000 20-10-214-032-0000 20-10-214-032-0000 20-10-213-006-0000 20-10-213-006-0000 | 868 E OAKWOOD BLVD 664 E 46TH ST 3923 S VINCENNES AVE 709 E BOWEN AVE 2301 S DR MARTIN LUTHER KING JR DR 4141 S DREXEL BLVD 3800 S LAKE PARK AVE 4644 S EVANS AVE 706 E 42ND ST 3615 S ELLIS AVE 638 E 44TH ST 3613 S ELLIS AVE 2930 S ELLIS AVE 4823 S EVANS AVE 4850 S ST LAWRENCE AVE 4850 S ST LAWRENCE AVE 4811 S LANGLEY AVE 4720 S EVANS AVE | Owned by City | RM-5 RT-4 RM-5 RT-4 PD 33 RM-5 RT-4 RM-5 RT-4 RM-5 RT-4 RM-5 RT-4 RM-5 PD 11: RM-5 RM-5 RM-5 RM-5 RM-5 RM-5 RM-5 RM-5 | 4 GRAND BOULEVARD 4 GRAND BOULEVARD 4 GRAND BOULEVARD 4 NEAR SOUTH SIDE 4 OAKLAND 4 OAKLAND 4 GRAND BOULEVARD 4 GRAND BOULEVARD 4 OAKLAND 5 OAKLAND 6 GRAND BOULEVARD 7 OAKLAND 8 OAKLAND 8 OAKLAND 9 OAKLAND | Partially Verified - Unverified - Partially Verified - | 3/25/1983 - - - - - - - - - - - - - - - - - - - |
| 17-35-103-013-0000 20-03-419-037-0000 20-03-219-016-62-0000 20-03-219-014-0000 17-27-201-006-0000 20-02-113-025-0000 17-35-101-075-0000 20-03-219-025-0000 17-34-410-008-0000 20-03-404-041-0000 17-34-410-007-0000 17-27-409-067-0000 20-10-214-032-0000 20-10-214-032-0000 20-10-213-006-0000 20-10-213-006-0000 20-10-213-006-0000 20-10-213-005-0000 17-34-321-004-0000 | 868 E OAKWOOD BLVD 664 E 46TH ST 3923 S VINCENNES AVE 709 E BOWEN AVE 2301 S DR MARTIN LUTHER KING JR DR 4141 S DREKEB LIVD 3800 S LAKE PARK AVE 4644 S EVANS AVE 706 E 42ND ST 3615 S ELLIS AVE 638 E 44TH ST 3613 S ELLIS AVE 2930 S ELLIS AVE 4823 S EVANS AVE 4823 S EVANS AVE 4825 S T LAWRENCE AVE 4811 S LANGLEY AVE 4811 S LANGLEY AVE 4720 S EVANS AVE 309 S STATE ST | Owned by City | - RM-5 - RT-4 - PD 33 - RM-5 - PD 11: - RM-5 - POS-2 - RM-5 | 4 GRAND BOULEVARD 4 GRAND BOULEVARD 4 GRAND BOULEVARD 7 GRAND BOULEVARD 7 OAKLAND 7 OAKLAND 7 GRAND BOULEVARD 7 GRAND BOULEVARD 7 GRAND BOULEVARD 7 OAKLAND 7 GRAND BOULEVARD 7 OAKLAND 7 GRAND BOULEVARD 7 OAKLAND 7 GRAND BOULEVARD | Partially Verified - Unverified - Partially Verified - | 3/25/1983 - |
| 17-35-103-013-0000 20-03-219-010-62-0000 20-03-219-014-0000 20-03-219-014-0000 17-27-201-006-0000 20-03-219-013-025-0000 17-35-101-075-0000 20-03-219-025-0000 17-34-410-008-0000 20-03-219-025-0000 17-34-410-007-0000 17-27-409-067-0000 20-10-213-005-0000 20-10-213-005-0000 20-10-213-005-0000 20-10-213-006-0000 20-10-213-006-0000 20-10-213-006-0000 20-10-235-021-0000 17-34-321-004-0000 20-10-235-021-0000 20-10-235-021-0000 | 868 E OAKWOOD BLVD 664 E 46TH ST 3923 S VINCENNES AVE 709 E BOWEN AVE 2301 S DR MARTIN LUTHER KING JR DR 4141 S DREXEL BLVD 3800 S LAKE PARK AVE 4644 S EVANS AVE 706 E 42ND ST 3615 S ELLIS AVE 638 E 44TH ST 3613 S ELLIS AVE 2930 S ELLIS AVE 4823 S EVANS AVE 4153 S VINCENNES AVE 4850 S ST LAWRENCE AVE 4811 S LANGLEY AVE 4720 S EVANS AVE 4720 S EVANS AVE 4730 S EVANS AVE 4730 S EVANS AVE 4730 S EVANS AVE 4730 S EVANS AVE | Owned by City | - RM-5 - RT-4 - RM-5 - RT-5 - RM-5 - RM-5 - RM-5 - RM-5 - RM-5 - RT-4 - RM-5 - RT-4 - RM-5 - RT-5 - RM-5 - | 4 GRAND BOULEVARD 4 GRAND BOULEVARD 4 GRAND BOULEVARD 5 AND BOULEVARD 4 NEAR SOUTH SIDE 4 OAKLAND 4 GRAND BOULEVARD 4 GRAND BOULEVARD 4 GRAND BOULEVARD 4 GRAND BOULEVARD 4 OAKLAND 3 DOUGLAS 4 GRAND BOULEVARD 5 GRAND BOULEVARD 5 GRAND BOULEVARD 6 GRAND BOULEVARD 7 GRAND BOULEVARD | Partially Verified - | 3/25/1983 - 3/25/1983 - - - - - - - - - - - - - - |
| 17-35-103-013-0000 20-03-210-062-0000 20-03-219-014-0000 20-03-219-014-0000 17-27-201-006-0000 20-03-219-013-0000 20-03-219-03-0000 20-03-219-025-0000 17-34-410-008-0000 20-03-219-025-0000 17-34-410-007-0000 17-27-409-067-0000 20-10-214-032-0000 20-10-210-033-0000 20-10-215-004-0000 20-10-213-006-0000 20-10-213-006-0000 20-10-233-0027-0000 17-34-410-007-0000 17-34-321-004-0000 20-03-230-027-0000 17-34-410-017-0000 | 868 E OAKWOOD BLVD 664 E 46TH ST 3923 S VINCENNES AVE 709 E BOWEN AVE 2301 S DR MARTIN LUTHER KING JR DR 4141 S DREXEL BLVD 3800 S LAKE PARK AVE 4644 S EVANS AVE 706 E 42ND ST 3615 S ELLIS AVE 638 E 44TH ST 6313 S ELLIS AVE 2930 S ELLIS AVE 4823 S EVANS AVE 4153 S VINCENNES AVE 4850 S ST LAWRENCE AVE 4811 S LANGLEY AVE 4720 S EVANS AVE 309 S STATE ST 3044 S GREENWOOD AVE 3637 S ELLIS AVE | Owned by City | - RM-5 - RT-4 - PD 33 - RM-5 - RM-5 - RM-5 - RM-5 - RM-5 - RM-5 - RT-4 - RM-5 - PD 11: - RM-5 - POS-2 - RM-5 - RM-5 - PM-5 - PM-5 - PM-5 - RM-5 | 4 GRAND BOULEVARD 4 GRAND BOULEVARD 4 GRAND BOULEVARD 4 NEAR SOUTH SIDE 4 OAKLAND 4 OAKLAND 4 GRAND BOULEVARD 4 GRAND BOULEVARD 4 GRAND BOULEVARD 4 OAKLAND 3 OAKLAND 4 GRAND BOULEVARD 5 OAKLAND 5 OAKLAND 6 GRAND BOULEVARD 6 GRAND BOULEVARD 7 GRAND BOULEVARD 8 GRAND BOULEVARD 9 GRAND BOULEVARD 9 GRAND BOULEVARD 9 GRAND BOULEVARD 9 GRAND BOULEVARD 1 GRAND BOULEVARD 2 GRAND BOULEVARD 2 GRAND BOULEVARD 3 GRAND BOULEVARD 4 GRAN | Partially Verified - Unverified - Partially Verified - | 3/25/1983 - - - - - - - - - - - - - - - - - - - |
| 17-35-103-013-0000 20-03-419-037-0000 20-03-219-016-62-0000 20-03-219-014-0000 17-27-201-005-0000 20-02-13-025-0000 17-35-101-075-0000 20-03-219-025-0000 17-34-410-008-0000 20-03-404-041-0000 17-34-410-007-0000 20-10-214-032-0000 20-10-214-032-0000 20-10-213-005-0000 20-10-213-005-0000 20-10-213-005-0000 20-10-233-027-0000 17-34-321-004-0000 20-02-303-027-0000 17-34-3410-17-0000 20-03-30-07-00000 20-10-213-005-0000 | 868 E OAKWOOD BLVD 664 E 46TH ST 3923 S VINCENNES AVE 709 E BOWEN AVE 2301 S DR MARTIN LUTHER KING JR DR 4141 S DREKEB BLVD 3800 S LAKE PARK AVE 4644 S EVANS AVE 706 E 42ND ST 3615 S ELLIS AVE 638 E 44TH ST 3613 S ELLIS AVE 2930 S ELLIS AVE 4823 S EVANS AVE 4823 S EVANS AVE 4825 S T LAWRENCE AVE 4811 S LANGLEY AVE 4811 S LANGLEY AVE 4720 S EVANS AVE 309 S STATE ST 4304 S GREENWOOD AVE 3637 S ELLIS AVE 4314 S EVANS AVE | Owned by City | - RM-5 RT-4 PD 33: RM-5 RM-5 RM-5 RM-5 RM-5 RM-5 RM-5 RM-5 | 4 GRAND BOULEVARD 4 GRAND BOULEVARD 4 GRAND BOULEVARD 4 GRAND BOULEVARD 7 OAKLAND 6 OAKLAND 6 GRAND BOULEVARD 7 OAKLAND 7 OAKLAND 7 OAKLAND 7 OAKLAND 7 OAKLAND 7 OAKLAND 8 OOULEVARD 8 OOULEVARD 9 OAKLAND 9 OOULEVARD 9 OAKLAND 9 OOULEVARD 9 OOULEVARD 9 ORAND BOULEVARD | Partially Verified - | 3/25/1983 - |
| 17-35-103-013-0000 20-03-219-01-062-0000 20-03-219-014-0000 17-27-201-006-0000 20-03-219-014-0000 17-35-101-075-0000 20-03-219-038-0000 20-03-219-025-0000 17-34-410-008-0000 20-03-219-025-0000 17-34-410-007-0000 17-34-410-007-0000 17-27-099-067-0000 20-10-219-035-0000 20-10-219-0000 20-10-219-0000 20-10-219-0000 20-10-219-0000 20-10-219-0000 20-10-219-0000 20-10-219-0000 17-34-410-017-0000 17-34-410-017-0000 17-34-410-017-0000 17-34-410-017-0000 | 868 E OAKWOOD BLVD 664 E 46TH ST 3923 S VINCENNES AVE 709 E BOWEN AVE 2301 S DR MARTIN LUTHER KING JR DR 4141 S DREXEL BLVD 3800 S LAKE PARK AVE 4644 S EVANS AVE 706 E 42ND ST 3615 S ELLIS AVE 638 E 44TH ST 3613 S ELLIS AVE 2930 S ELLIS AVE 4823 S EVANS AVE 4153 S VINCENNES AVE 4850 S ST LAWRENCE AVE 4850 S ST LAWRENCE AVE 4811 S LANGLEY AVE 4720 S EVANS AVE 4720 S EVANS AVE 309 S STATE ST 4304 S GREENWOOD AVE 3637 S ELLIS AVE 4314 S EVANS AVE | Owned by City | - RM-5 - RT-4 - RM-5 - RT-5 - RM-5 - RM-5 - RM-5 - RM-5 - RT-4 - RM-5 - RT-4 - RM-5 - RT-4 - RM-5 - P0 11: - RM-5 - P0 12: - RM-5 - RM- | 4 GRAND BOULEVARD 4 GRAND BOULEVARD 4 GRAND BOULEVARD 5 NEAR SOUTH SIDE 4 OAKLAND 4 OAKLAND 4 GRAND BOULEVARD 4 GRAND BOULEVARD 4 GRAND BOULEVARD 4 GRAND BOULEVARD 4 OAKLAND 3 DOUGLAS 5 GRAND BOULEVARD 4 GRAND BOULEVARD 4 GRAND BOULEVARD 5 GRAND BOULEVARD 6 GRAND BOULEVARD 7 GRAND BOULEVARD | Partially Verified - | 3/25/1983 - 3/25/1983 |
| 17-35-103-013-0000 20-03-419-037-0000 20-03-219-016-62-0000 20-03-219-014-0000 17-27-201-005-0000 20-02-13-025-0000 17-35-101-075-0000 20-03-219-025-0000 17-34-410-008-0000 20-03-404-041-0000 17-34-410-007-0000 20-10-214-032-0000 20-10-214-032-0000 20-10-213-005-0000 20-10-213-005-0000 20-10-213-005-0000 20-10-233-027-0000 17-34-321-004-0000 20-02-303-027-0000 17-34-3410-17-0000 20-03-30-07-00000 20-10-213-005-0000 | 868 E OAKWOOD BLVD 664 E 46TH ST 3923 S VINCENNES AVE 709 E BOWEN AVE 2301 S DR MARTIN LUTHER KING JR DR 4141 S DREKEB BLVD 3800 S LAKE PARK AVE 4644 S EVANS AVE 706 E 42ND ST 3615 S ELLIS AVE 638 E 44TH ST 3613 S ELLIS AVE 2930 S ELLIS AVE 4823 S EVANS AVE 4823 S EVANS AVE 4825 S T LAWRENCE AVE 4811 S LANGLEY AVE 4811 S LANGLEY AVE 4720 S EVANS AVE 309 S STATE ST 4304 S GREENWOOD AVE 3637 S ELLIS AVE 4314 S EVANS AVE | Owned by City | - RM-5 RT-4 PD 33: RM-5 RM-5 RM-5 RM-5 RM-5 RM-5 RM-5 RM-5 | 4 GRAND BOULEVARD 4 GRAND BOULEVARD 4 GRAND BOULEVARD 4 GRAND BOULEVARD 7 OAKLAND 6 OAKLAND 6 GRAND BOULEVARD 7 OAKLAND 7 OAKLAND 7 OAKLAND 7 OAKLAND 7 OAKLAND 7 OAKLAND 8 OOULEVARD 8 OOULEVARD 9 OAKLAND 9 OOULEVARD 9 OAKLAND 9 OOULEVARD 9 OOULEVARD 9 ORAND BOULEVARD | Partially Verified - | 3/25/1983 - |
| 17-35-103-013-0000 20-03-219-016-20000 20-03-219-014-0000 17-27-201-006-0000 20-03-219-014-0000 17-35-101-075-0000 20-03-219-035-0000 20-03-219-025-0000 17-34-410-008-0000 20-03-219-025-0000 17-34-410-007-0000 17-27-409-067-0000 20-10-214-032-0000 20-10-210-033-0000 20-10-215-004-0000 20-10-219-003-20000 20-10-213-006-0000 20-10-213-006-0000 20-10-23-006-0000 20-10-23-006-0000 20-10-23-006-0000 20-10-23-006-0000 20-10-23-006-0000 20-10-23-006-0000 20-10-23-006-0000 20-10-23-006-0000 20-10-23-006-0000 20-10-23-006-0000 20-10-23-006-0000 20-10-23-006-0000 20-10-3-05-00000 20-10-3-05-00000 20-10-3-05-000000 20-10-3-05-000000000000000000000000000000 | 868 E OAKWOOD BLVD 664 E 46TH ST 3923 S VINCENNES AVE 709 E BOWEN AVE 2301 S DR MARTIN LUTHER KING JR DR 4141 S DREXEL BLVD 3800 S LAKE PARK AVE 4644 S EVANS AVE 706 E 42ND ST 3615 S ELLIS AVE 638 E 44TH ST 3613 S ELLIS AVE 2930 S ELLIS AVE 4823 S EVANS AVE 4153 S VINCENNES AVE 4850 S ST LAWRENCE AVE 4850 S ST LAWRENCE AVE 4811 S LANGLEY AVE 4720 S EVANS AVE 309 S STATE ST 3044 S GREENWOOD AVE 3637 S ELLIS AVE 4314 S EVANS AVE 4314 S EVANS AVE 4314 S EVANS AVE 536 S TS ELLIS AVE | Owned by City | - RM-5 - RT-4 - PD 33 - RM-5 - PD 11: - RM-5 - POS-2 - RM-5 | 4 GRAND BOULEVARD 4 GRAND BOULEVARD 4 GRAND BOULEVARD 4 GRAND BOULEVARD 7 AND BOULEVARD 4 OAKLAND 4 OAKLAND 6 GRAND BOULEVARD 7 AND BOULEVARD 7 AND BOULEVARD 8 AND BOULEVARD 9 GRAND BOULEVARD 9 AND | Partially Verified - Unverified - Partially Verified - | 3/25/1983 |
| 17-35-103-013-0000 20-03-419-037-0000 20-03-219-016-62-0000 20-03-219-014-0000 17-27-201-006-00000 20-02-13-025-0000 17-35-101-075-0000 20-03-219-025-0000 17-34-410-008-0000 20-03-404-041-0000 17-34-410-007-0000 20-10-214-032-0000 20-10-214-032-0000 20-10-213-006-0000 20-10-213-006-0000 20-10-233-021-0000 17-34-321-004-0000 20-10-23-007-0000 17-34-34-10-017-0000 20-03-217-0000 17-34-410-038-0000 20-02-103-038-0000 17-35-101-007-0000 | 868 E OAKWOOD BLVD 664 E 46TH ST 3923 S VINCENNES AVE 709 E BOWEN AVE 2301 S DR MARTIN LUTHER KING JR DR 4141 S DREKEB LIVD 3800 S LAKE PARK AVE 4644 S EVANS AVE 706 E 42ND ST 3615 S ELLIS AVE 638 E 44TH ST 3613 S ELLIS AVE 2930 S ELLIS AVE 4823 S EVANS AVE 4823 S EVANS AVE 4823 S EVANS AVE 4825 S T LAWRENCE AVE 4811 S LANGLEY AVE 4720 S EVANS AVE 309 S STATE ST 4304 S GREENWOOD AVE 3637 S ELLIS AVE 4314 S EVANS AVE 4314 S EVANS AVE 538 E 37TH ST 3982 S ELLIS AVE 3713 S ELLIS AVE | Owned by City | - RM-5 - RT-4 - PD 33 - RM-5 - RM-5 - RM-5 - RM-5 - RM-5 - RT-4 - RM-5 - PD 11: - RM-5 - POS-2 - RM-5 | 4 GRAND BOULEVARD 4 GRAND BOULEVARD 4 GRAND BOULEVARD 4 GRAND BOULEVARD 7 OAKLAND 4 OAKLAND 4 GRAND BOULEVARD 4 OAKLAND 6 GRAND BOULEVARD 7 OAKLAND 7 OAKLAND 7 OAKLAND 7 OAKLAND 8 GRAND BOULEVARD 9 OAKLAND 9 OAKLAND 9 OAKLAND 10 OAKLAND 10 OAKLAND 10 OAKLAND 10 OAKLAND 11 OAKLAND 12 OAKLAND 13 OAKLAND 14 GRAND BOULEVARD 15 OAKLAND 16 OAKLAND 17 OAKLAND 18 OAKLAND | Partially Verified - | 3/25/1983 - |
| 17-35-103-013-0000 20-03-419-037-0000 20-03-219-014-0000 17-27-201-005-0000 20-03-219-014-0000 17-35-101-075-0000 20-03-219-025-0000 17-35-101-075-0000 20-03-219-025-0000 17-34-410-008-0000 20-03-404-041-0000 17-34-410-007-0000 20-10-214-032-0000 20-10-214-032-0000 20-10-213-005-0000 20-10-213-005-0000 17-34-321-004-0000 20-10-235-021-0000 17-34-410-038-0000 20-02-03-10-388-0000 17-35-101-007-0000 17-35-101-007-0000 20-10-213-010000 20-10-213-017-0000 20-10-213-017-0000 20-10-213-017-0000 20-10-213-017-0000 20-10-213-017-0000 20-10-213-017-0000 20-10-213-017-0000 20-10-213-017-0000 20-10-213-017-0000 20-10-213-017-0000 20-10-213-017-00000 20-10-213-017-00000 20-10-213-017-00000 20-10-213-017-00000 20-10-213-017-00000 | 868 E OAKWOOD BLVD 664 E 4GTH ST 3923 S VINCENNES AVE 709 E BOWEN AVE 2301 S DR MARTIN LUTHER KING JR DR 4141 S DREKEB BLVD 3800 S LAKE PARK AVE 4644 S EVANS AVE 706 E 42ND ST 3615 S ELLIS AVE 638 E 44TH ST 3613 S ELLIS AVE 2930 S ELLIS AVE 4823 S EVANS AVE 4823 S EVANS AVE 4850 S ST LAWRENCE AVE 4811 S LANGLEY AVE 4870 S EVANS AVE 309 S STATE ST 4304 S GREENWOOD AVE 3637 S ELLIS AVE 4314 S EVANS AVE 4314 S EVANS AVE 4315 S S TLAST ST 4304 S GREENWOOD AVE 3637 S ELLIS AVE 4314 S EVANS AVE 4315 S S TH ST 3982 S ELLIS AVE 4817 S LANGLEY AVE 4817 S LANGLEY AVE 4518 S TH ST 3982 S ELLIS AVE 4817 S LANGLEY AVE 4817 S LANGLEY AVE 4817 S LANGLEY AVE 4518 S TH ST 3982 S ELLIS AVE 4817 S LANGLEY AVE | Owned by City | - RM-5 - RT-4 - PD 33 - RM-5 - PD 11: - RM-5 - POS-2 - RM-5 - RM- | 4 GRAND BOULEVARD 4 GRAND BOULEVARD 4 GRAND BOULEVARD 4 GRAND BOULEVARD 7 OAKLAND 6 OAKLAND 6 GRAND BOULEVARD 7 OAKLAND 7 OAKLAND 7 OAKLAND 7 OAKLAND 8 OAKLAND 8 OAKLAND 8 OAKLAND 8 OAKLAND 9 OAKLAND | Partially Verified - Partially | 3/25/1983 - 3/25/1983 |
| 17-35-103-013-0000 20-03-219-01-062-0000 20-03-219-014-0000 17-27-201-006-0000 20-03-219-014-0000 17-35-101-075-0000 20-03-219-025-0000 17-35-101-075-0000 20-03-219-025-0000 17-34-410-008-0000 20-03-219-025-0000 17-34-410-007-0000 17-27-409-067-0000 20-10-210-033-0000 20-10-210-033-0000 20-10-210-033-0000 20-10-210-033-0000 20-10-210-033-0000 20-10-210-033-0000 20-10-210-033-0000 20-10-210-033-0000 20-10-210-033-0000 20-10-213-035-0000 17-34-410-017-0000 20-03-101-031-0000 20-03-101-0000 20-03-101-0000 20-03-101-0000 20-03-101-0000 20-03-101-0000 20-03-101-0000 20-03-101-0000 20-03-101-0000 20-03-11-0000 20-03-211-009-0000 20-03-211-009-0000 20-03-211-009-0000 | 868 E OAKWOOD BLVD 664 E 46TH ST 3923 S VINCENNES AVE 709 E BOWEN AVE 2301 S DR MARTIN LUTHER KING JR DR 4141 S DREXEL BLVD 3800 S LAKE PARK AVE 4644 S EVANS AVE 706 E 42ND ST 3615 S ELLIS AVE 638 E 44TH ST 3613 S ELLIS AVE 2930 S ELLIS AVE 4823 S EVANS AVE 4153 S VINCENNES AVE 4850 S ST LAWRENCE AVE 4811 S LANGLEY AVE 4720 S EVANS AVE 303 S STATE ST 3040 S GREENWOOD AVE 3637 S ELLIS AVE 4314 S EVANS AVE 4314 S EVANS AVE 4314 S EVANS AVE 4315 S ELLIS AVE 4314 S EVANS AVE 4315 S ELLIS AVE 4314 S EVANS AVE 5637 S ELLIS AVE 4315 S LANGLEY AVE 4315 S ELLIS AVE | Owned by City | - RM-5 - RT-4 - PD 33 - RM-5 - RM-5 - RM-5 - RM-5 - RT-4 - RM-5 - RT-4 - RM-5 - RT-4 - RM-5 - PD 11: - RM-5 - PO 12: - RM-5 - RM | 4 GRAND BOULEVARD 4 GRAND BOULEVARD 4 GRAND BOULEVARD 4 NEAR SOUTH SIDE 4 OAKLAND 4 OAKLAND 4 GRAND BOULEVARD 4 GRAND BOULEVARD 4 GRAND BOULEVARD 4 OAKLAND 6 GRAND BOULEVARD 4 OAKLAND 6 GRAND BOULEVARD 6 GRAND BOULEVARD 6 GRAND BOULEVARD 7 GRAND BOULEVARD 7 GRAND BOULEVARD 8 GRAND BOULEVARD 9 OAKLAND 9 GRAND BOULEVARD 9 OAKLAND 9 OAKLAND 9 OAKLAND 9 OAKLAND 9 GRAND BOULEVARD 9 OAKLAND 9 OAKLAND 9 OAKLAND 9 OAKLAND 9 GRAND BOULEVARD 9 OAKLAND | Partially Verified - Partially | 3/25/1983 - |
| 17-35-103-013-0000 20-03-219-016-20000 20-03-219-014-0000 20-03-219-014-0000 17-27-201-006-0000 20-03-219-014-0000 17-35-101-075-0000 20-03-219-025-0000 17-34-410-008-0000 20-03-219-025-0000 17-34-410-007-0000 17-27-409-067-0000 20-10-214-032-0000 20-10-214-032-0000 20-10-215-003-2000 20-10-215-003-2000 20-10-215-003-2000 17-34-410-017-0000 17-34-410-017-0000 17-34-410-017-0000 20-03-215-038-0000 17-35-101-007-0000 20-03-211-007-0000 20-03-211-007-0000 20-03-211-007-0000 20-03-211-009-0000 20-03-211-009-0000 20-03-211-009-0000 20-03-211-009-0000 20-03-211-009-0000 20-03-210-008-0000 20-03-210-008-0000 | 868 E OAKWOOD BLVD 664 E 46TH ST 3923 S VINCENNES AVE 709 E BOWEN AVE 2301 S DR MARTIN LUTHER KING JR DR 4141 S DREXEL BLVD 3800 S LAKE PARK AVE 4644 S EVANS AVE 706 E 42ND ST 3615 S ELLIS AVE 638 E 44TH ST 3613 S ELLIS AVE 2930 S ELLIS AVE 4823 S EVANS AVE 4823 S EVANS AVE 4850 S ST LAWRENCE AVE 4811 S LANGLEY AVE 4720 S EVANS AVE 309 S STATE ST 4304 S GREENWOOD AVE 3637 S ELLIS AVE 4314 S EVANS AVE 7313 S ELLIS AVE 4314 S EVANS AVE 4314 S EVANS AVE 4315 S LANGLEY AVE 4314 S EVANS AVE 4314 S EVANS AVE 5373 S ELLIS AVE 4314 S EVANS AVE 5373 S ELLIS AVE 43713 S ELLIS AVE | Owned by City | - RM-5 - RT-4 - PD 33 - RM-5 - PO 111 - RM-5 - PO 5-2 - RM-5 - RM | 4 GRAND BOULEVARD 4 GRAND BOULEVARD 4 GRAND BOULEVARD 4 GRAND BOULEVARD 4 OAKLAND 4 OAKLAND 4 GRAND BOULEVARD 4 OAKLAND 4 GRAND BOULEVARD 4 OAKLAND 6 GRAND BOULEVARD 6 OAKLAND 7 OAKLAND 7 OAKLAND 8 OOLLEVARD 9 OAKLAND 9 OOLLEVARD 9 OAKLAND 10 OOLLEVARD 11 GRAND BOULEVARD 12 GRAND BOULEVARD 13 GRAND BOULEVARD 14 GRAND BOULEVARD 15 GRAND BOULEVARD 16 GRAND BOULEVARD 17 OAKLAND 18 OAKLAND 19 OAKLAND | Partially Verified - | 3/25/1983 |
| 17-35-103-013-0000 20-03-419-037-0000 20-03-219-016-62-0000 20-03-219-014-0000 17-27-201-005-0000 20-02-13-025-0000 17-35-101-075-0000 20-03-219-025-0000 17-34-410-008-0000 20-03-404-041-0000 17-27-409-067-0000 20-10-214-032-0000 20-10-213-005-0000 20-10-213-005-0000 20-10-213-005-0000 17-34-410-00000 20-10-213-005-0000 20-10-213-005-0000 20-10-213-005-0000 17-34-410-038-0000 20-02-03-303-0000 17-35-101-007-0000 20-10-213-017-0000 20-10-213-017-0000 20-10-213-017-0000 20-10-213-017-0000 20-10-213-017-0000 20-10-213-017-0000 20-03-211-009-0000 20-03-211-009-0000 20-03-03-021-0000 20-03-03-011-0000 20-03-03-011-0000 20-03-03-011-0000 20-03-03-025-0000 | 868 E OAKWOOD BLVD 664 E 46TH ST 3923 S VINCENNES AVE 709 E BOWEN AVE 2301 S DR MARTIN LUTHER KING JR DR 4141 S DREKEB BLVD 3800 S LAKE PARK AVE 4644 S EVANS AVE 706 E 42ND ST 3615 S ELLIS AVE 638 E 44TH ST 3613 S ELLIS AVE 2930 S ELLIS AVE 4823 S EVANS AVE 4823 S EVANS AVE 4850 S ST LAWRENCE AVE 4811 S LANGLEY AVE 4870 S EVANS AVE 309 S STATE ST 4304 S GREENWOOD AVE 3637 S ELLIS AVE 4314 S EVANS AVE 4314 S EVANS AVE 4315 S S TLAGER ST 4304 S GREENWOOD AVE 4367 S ELLIS AVE 4314 S EVANS AVE 4314 S EVANS AVE 5758 E 37TH ST 3982 S ELLIS AVE 4871 S LANGLEY AVE 4871 S LANGLEY AVE 4875 S LANGLEY AVE 4875 S LONGLEY AVE 4875 S S TH ST 3975 S OREKEL BLVD 4333 S EVANS AVE 4333 S EVANS AVE 4333 S EVANS AVE 4446 S UNIVERSITY AVE | Owned by City | - RM-5 - RT-4 - RM-5 - RT-5 - RM-5 - RM-5 - RM-5 - RM-5 - RT-4 - RM-5 - RT-4 - RM-5 - RT-4 - RM-5 - | 4 GRAND BOULEVARD 4 GRAND BOULEVARD 4 GRAND BOULEVARD 4 GRAND BOULEVARD 4 OAKLAND 4 OAKLAND 4 GRAND BOULEVARD 4 GRAND BOULEVARD 4 GRAND BOULEVARD 4 OAKLAND 3 DOUGLAS 4 GRAND BOULEVARD 6 GRAND BOULEVARD 7 GRAND BOULEVARD 9 GRAND BOULEVARD 1 GRAND BOULEVARD 1 GRAND BOULEVARD 1 GRAND BOULEVARD 2 GRAND BOULEVARD 3 OAKLAND 4 OAKLAND 4 OAKLAND 5 OAKLAND 5 OAKLAND 5 OAKLAND 6 GRAND BOULEVARD 7 OAKLAND 7 OAKLAND 7 OAKLAND 8 GRAND BOULEVARD 8 OAKLAND 9 OAKLAND | Partially Verified - Partially | 3/25/1983 - |
| 17-35-103-013-0000 20-03-219-01-062-0000 20-03-219-014-0000 17-27-201-006-0000 20-03-219-014-0000 17-35-101-075-0000 20-03-219-03-0000 20-03-219-03-0000 20-03-219-03-0000 17-34-410-008-0000 17-34-410-008-0000 17-34-410-007-0000 17-27-409-067-0000 20-10-210-033-0000 20-10-210-033-0000 20-10-210-033-0000 20-10-210-033-0000 20-10-210-033-0000 20-10-210-033-0000 20-10-210-033-0000 20-10-210-033-0000 20-10-210-033-0000 20-10-210-033-0000 20-10-213-017-0000 20-03-217-004-0000 20-03-217-004-0000 20-03-211-007-0000 20-03-211-007-0000 20-03-211-007-0000 20-03-404-0022-0000 20-03-420-011-0000 20-03-219-011-0000 20-03-219-011-0000 20-03-219-011-0000 20-03-219-011-0000 20-03-219-011-0000 20-03-219-011-0000 | 868 E OAKWOOD BLVD 664 E 46TH ST 3923 S VINCENNES AVE 709 E BOWEN AVE 2301 S DR MARTIN LUTHER KING JR DR 4141 S DREXEL BLVD 3800 S LAKE PARK AVE 4644 S EVANS AVE 706 E 42ND ST 3615 S ELLIS AVE 638 E 44TH ST 3613 S ELLIS AVE 2930 S ELLIS AVE 4823 S EVANS AVE 4153 S VINCENNES AVE 4850 S ST LAWRENCE AVE 4811 S LANGLEY AVE 4720 S EVANS AVE 4720 S EVANS AVE 4314 S EVANS AVE 303 S STATE ST 3982 S ELLIS AVE 4314 S EVANS AVE 4314 S EVANS AVE 4315 S LANGLEY AVE 4314 S EVANS AVE 5637 S ELLIS AVE 4314 S EVANS AVE 758 E 37TH ST 3982 S ELLIS AVE 4847 S LANGLEY AVE 4517 S LAKE PARK AVE 705 E 40TH ST 3975 S DREXEL BLVD 4533 S EVANS AVE 4546 S UNIVERSITY AVE 4416 S UNIVERSITY AVE 4416 S UNIVERSITY AVE | Owned by City | - RM-5 - RT-4 - PD 33 - RM-5 - PD 11: - RM-5 - PO 5-2 - RM-5 - RM | 4 GRAND BOULEVARD 4 GRAND BOULEVARD 4 GRAND BOULEVARD 4 NEAR SOUTH SIDE 4 OAKLAND 4 OAKLAND 4 GRAND BOULEVARD 4 GRAND BOULEVARD 4 GRAND BOULEVARD 4 OAKLAND 6 GRAND BOULEVARD 4 OAKLAND 6 GRAND BOULEVARD 6 GRAND BOULEVARD 6 GRAND BOULEVARD 7 GRAND BOULEVARD 8 GRAND BOULEVARD 9 OAKLAND | Partially Verified - Unverified - Partially Verified - | 3/25/1983 - |
| 17-35-103-013-0000 20-03-219-016-20000 20-03-219-014-0000 17-27-201-006-0000 20-03-219-014-0000 17-37-201-006-0000 20-03-219-013-025-0000 17-35-101-075-0000 20-03-219-025-0000 17-34-410-008-0000 20-03-219-025-0000 17-34-410-007-0000 20-10-214-032-0000 20-10-214-032-0000 20-10-215-003-0000 20-10-215-003-0000 20-10-215-001-0000 17-34-410-017-0000 17-34-410-017-0000 20-03-217-004-0000 20-03-215-004-0000 20-03-215-004-0000 20-03-211-009-0000 20-03-211-009-0000 20-03-211-009-0000 20-03-211-009-0000 20-03-211-009-0000 20-03-211-009-0000 20-03-211-009-0000 20-03-240-011-0000 20-03-240-011-0000 20-03-240-011-0000 20-03-240-011-0000 20-03-210-00000 20-03-210-0000000 20-03-210-00000000 20-03-210-000000000000000000000000000000 | 868 E OAKWOOD BLVD 664 E 46TH ST 3923 S VINCENNES AVE 709 E BOWEN AVE 2301 S DR MARTIN LUTHER KING JR DR 4141 S DREXEL BLVD 3800 S LAKE PARK AVE 4644 S EVANS AVE 706 E 42ND ST 3615 S ELLIS AVE 638 E 44TH ST 3613 S ELLIS AVE 2930 S ELLIS AVE 4823 S EVANS AVE 4823 S EVANS AVE 4850 S ST LAWRENCE AVE 4811 S LANGLEY AVE 4720 S EVANS AVE 309 S STATE ST 4304 S GREENWOOD AVE 3637 S ELLIS AVE 3713 S ELLIS AVE 4314 S EVANS AVE 4314 S EVANS AVE 4315 LIS AVE 4314 S EVANS AVE 586 S ST LLIS AVE 4314 S EVANS AVE 798 E 3TTH ST 3982 S ELLIS AVE 4314 S EVANS AVE 7985 S DREXE BLIS AVE 4517 S LAKE PARK AVE 705 E 40TH ST 3975 S DREXE BLVD 4533 S EVANS AVE | Owned by City | - RM-5 - RT-4 - PD 33 - RM-5 - PO 11: - RM-5 - PO 5-2 - RM-5 - RM | 4 GRAND BOULEVARD 4 GRAND BOULEVARD 4 GRAND BOULEVARD 4 GRAND BOULEVARD 4 OAKLAND 4 OAKLAND 4 GRAND BOULEVARD 4 GRAND BOULEVARD 4 GRAND BOULEVARD 4 OAKLAND 3 4 DOUGLAS 4 GRAND BOULEVARD 4 GRAND BOULEVARD 6 GRAND BOULEVARD 7 GRAND BOULEVARD 8 GRAND BOULEVARD 9 GRAND BOULEVARD 9 GRAND BOULEVARD 1 GRAND BOULEVARD 1 GRAND BOULEVARD 1 GRAND BOULEVARD 2 GRAND BOULEVARD 3 GRAND BOULEVARD 4 GRAND BOULEVARD 4 OAKLAND 4 GRAND BOULEVARD 5 GRAND BOULEVARD 6 GRAND BOULEVARD 7 OAKLAND 7 OAKLAND 8 GRAND BOULEVARD 9 OAKLAND 9 OAKLAND 9 OAKLAND 9 OAKLAND 9 GRAND BOULEVARD 9 OAKLAND 9 OAKLAND 9 GRAND BOULEVARD 9 OAKLAND 9 OAKLAND 9 GRAND BOULEVARD 9 OAKLAND | Partially Verified - Partially | 3/25/1983 - |
| 17-35-103-013-0000 20-03-219-013-0000 20-03-219-014-0000 20-03-219-014-0000 17-27-201-006-0000 20-03-219-013-025-0000 17-35-101-075-0000 20-03-219-025-0000 17-34-410-008-0000 20-03-219-025-0000 17-34-410-008-0000 20-03-404-00000 20-03-219-0000 20-10-219-03-0000 20-10-219-03-0000 20-10-219-03-0000 20-10-219-03-0000 20-10-219-03-0000 20-10-219-03-0000 20-10-219-03-0000 17-34-410-017-0000 20-03-03-05-0000 17-34-410-017-0000 20-03-03-0000 17-34-10-0000 20-03-03-0000 20-03-03-0000 20-03-03-0000 20-03-03-0000 20-03-03-0000 20-03-03-0000 20-03-03-0000 20-03-03-03-0000 20-03-03-03-0000 20-03-219-010-0000 20-03-219-010-0000 20-03-219-010-0000 20-03-219-010-0000 20-03-219-010-0000 20-03-219-010-0000 20-03-219-010-0000 20-03-219-010-0000 20-03-219-010-0000 20-03-219-010-0000 20-03-219-010-0000 20-03-219-010-0000 20-03-219-010-0000 | 868 E OAKWOOD BLVD 664 E 46TH ST 3923 S VINCENNES AVE 709 E BOWEN AVE 2301 S DR MARTIN LUTHER KING JR DR 4141 S DREXEL BLVD 3800 S LAKE PARK AVE 4644 S EVANS AVE 706 E 42ND ST 3615 S ELLIS AVE 638 E 44TH ST 3613 S ELLIS AVE 4823 S EVANS AVE 4833 S EVANS AVE 4850 S ST LAWRENCE AVE 4850 S ST LAWRENCE AVE 4811 S LANGLEY AVE 4720 S EVANS AVE 4720 S EVANS AVE 3637 S ELLIS AVE 4840 S S ST LAWRENCE AVE 4813 S LANGLEY AVE 4720 S EVANS AVE 758 E 37TH ST 3982 S ELLIS AVE 4847 S LANGLEY AVE 4517 S LAKE PARK AVE 758 E 37TH ST 3975 S CELLIS AVE 4847 S LANGLEY AVE 4517 S LAKE PARK AVE 705 E 40TH ST 3975 S DREXEL BLVD 4533 S EVANS AVE 4446 S UNIVERSITY AVE 4153 S LANGLEY AVE 4153 S LANGLEY AVE 4153 S LANGLEY AVE 4153 S LANGLEY AVE | Owned by City | - RM-5 - RT-4 - RM-5 - RM-5 - RM-5 - RM-5 - RM-5 - RM-5 - RT-4 - RM-5 - RT-4 - RM-5 - | 4 GRAND BOULEVARD 4 GRAND BOULEVARD 4 GRAND BOULEVARD 4 GRAND BOULEVARD 4 OAKLAND 4 OAKLAND 4 GRAND BOULEVARD 4 GRAND BOULEVARD 4 GRAND BOULEVARD 4 OAKLAND 3 DOUGLAS 5 GRAND BOULEVARD 4 GRAND BOULEVARD 6 GRAND BOULEVARD 7 GRAND BOULEVARD 9 GRAND BOULEVARD 1 GRAND BOULEVARD 1 GRAND BOULEVARD 1 GRAND BOULEVARD 2 GRAND BOULEVARD 3 OAKLAND 4 OAKLAND 4 OAKLAND 5 OAKLAND 5 OAKLAND 6 GRAND BOULEVARD 7 OAKLAND 7 OAKLAND 7 OAKLAND 8 GRAND BOULEVARD 9 OAKLAND 9 OAKLAND 9 GRAND BOULEVARD 9 OAKLAND | Partially Verified - Partially | 3/25/1983 - |
| 17-35-103-013-0000 20-03-219-01-062-0000 20-03-219-014-0000 17-27-201-006-0000 20-03-219-014-0000 17-35-101-075-0000 20-03-219-025-0000 17-35-101-075-0000 20-03-219-025-0000 17-34-410-008-0000 20-03-219-025-0000 17-34-410-007-0000 17-27-409-067-0000 20-10-210-033-0000 20-10-210-033-0000 20-10-210-033-0000 20-10-210-033-0000 20-10-210-033-0000 20-10-210-033-0000 20-10-210-033-0000 20-10-210-033-0000 20-10-210-033-0000 20-10-213-017-0000 20-10-213-017-0000 20-03-217-004-0000 20-03-217-004-0000 20-03-217-005-0000 20-03-219-010-0000 20-03-211-009-0000 20-03-219-010-0000 20-03-219-010-0000 20-03-219-010-0000 20-03-219-010-0000 20-03-219-010-0000 20-03-219-010-0000 20-03-219-010-0000 20-03-219-010-0000 20-03-219-010-0000 20-03-219-010-0000 20-03-219-010-0000 20-03-219-010-0000 20-03-215-010-0000 20-03-215-010-0000 20-03-215-010-0000 20-03-215-010-0000 20-03-215-010-0000 | 868 E OAKWOOD BLVD 664 E 46TH ST 3923 S VINCENNES AVE 709 E BOWEN AVE 2301 S DR MARTIN LUTHER KING JR DR 4141 S DREXEL BLVD 3800 S LAKE PARK AVE 4644 S EVANS AVE 706 E 42ND ST 3615 S ELLIS AVE 638 E 44TH ST 3613 S ELLIS AVE 2930 S ELLIS AVE 4823 S EVANS AVE 4153 S VINCENNES AVE 4850 S ST LAWRENCE AVE 4811 S LANGLEY AVE 4712 S EVANS AVE 4720 S EVANS AVE 4720 S EVANS AVE 4731 S ELLIS AVE 309 S STATE ST 3982 S ELLIS AVE 4314 S EVANS AVE 4314 S EVANS AVE 4315 S ELLIS AVE 4315 S EVANS AVE 4315 S EVANS AVE 4314 S EVANS AVE 4315 S ELLIS AVE 4315 S EVANS AVE 4315 S EVANS AVE 4315 S ELLIS AVE 4315 S EVANS AVE 4315 S EVANS AVE 4517 S LAKE PARK AVE 705 E 40TH ST 3982 S ELLIS AVE 4415 S LANGLEY AVE 4513 S LANGLEY AVE 4513 S LANGLEY AVE 4513 S LANGLEY AVE 4514 S LANGLEY AVE 4515 S LANGLEY AVE 4515 S LANGLEY AVE | Owned by City | - RM-5 - RT-4 - PD 33 - RM-5 - PO 13 - RM-5 - PO 13 - RM-5 - PO 14 - RM-5 - RM- | 4 GRAND BOULEVARD 4 GRAND BOULEVARD 4 GRAND BOULEVARD 4 GRAND BOULEVARD 4 OAKLAND 4 OAKLAND 4 GRAND BOULEVARD 4 GRAND BOULEVARD 4 GRAND BOULEVARD 4 OAKLAND 6 GRAND BOULEVARD 7 OAKLAND 7 OAKLAND 7 OAKLAND 7 OAKLAND 7 OAKLAND 8 OAKLAND 8 OAKLAND 9 OAKLAND 9 OAKLAND 9 OAKLAND 1 OAKLAND | Partially Verified - Unverified - Partially Verified - | 3/25/1983 - |
| 17-35-103-013-0000 20-03-219-013-0000 20-03-219-014-0000 20-03-219-014-0000 17-27-201-006-0000 20-03-219-013-025-0000 17-35-101-075-0000 20-03-219-025-0000 17-34-410-008-0000 20-03-219-025-0000 17-34-410-008-0000 20-03-404-00000 20-03-219-0000 20-10-219-03-0000 20-10-219-03-0000 20-10-219-03-0000 20-10-219-03-0000 20-10-219-03-0000 20-10-219-03-0000 20-10-219-03-0000 17-34-410-017-0000 20-03-03-05-0000 17-34-410-017-0000 20-03-03-0000 17-34-10-0000 20-03-03-0000 20-03-03-0000 20-03-03-0000 20-03-03-0000 20-03-03-0000 20-03-03-0000 20-03-03-0000 20-03-03-03-0000 20-03-03-03-0000 20-03-219-010-0000 20-03-219-010-0000 20-03-219-010-0000 20-03-219-010-0000 20-03-219-010-0000 20-03-219-010-0000 20-03-219-010-0000 20-03-219-010-0000 20-03-219-010-0000 20-03-219-010-0000 20-03-219-010-0000 20-03-219-010-0000 20-03-219-010-0000 | 868 E OAKWOOD BLVD 664 E 46TH ST 3923 S VINCENNES AVE 709 E BOWEN AVE 2301 S DR MARTIN LUTHER KING JR DR 4141 S DREXEL BLVD 3800 S LAKE PARK AVE 4644 S EVANS AVE 706 E 42ND ST 3615 S ELLIS AVE 638 E 44TH ST 3613 S ELLIS AVE 4823 S EVANS AVE 4833 S EVANS AVE 4850 S ST LAWRENCE AVE 4850 S ST LAWRENCE AVE 4811 S LANGLEY AVE 4720 S EVANS AVE 4720 S EVANS AVE 3637 S ELLIS AVE 4840 S S ST LAWRENCE AVE 4813 S LANGLEY AVE 4720 S EVANS AVE 758 E 37TH ST 3982 S ELLIS AVE 4847 S LANGLEY AVE 4517 S LAKE PARK AVE 758 E 37TH ST 3975 S CELLIS AVE 4847 S LANGLEY AVE 4517 S LAKE PARK AVE 705 E 40TH ST 3975 S DREXEL BLVD 4533 S EVANS AVE 4446 S UNIVERSITY AVE 4153 S LANGLEY AVE 4153 S LANGLEY AVE 4153 S LANGLEY AVE 4153 S LANGLEY AVE | Owned by City | - RM-5 - RT-4 - RM-5 - RM-5 - RM-5 - RM-5 - RM-5 - RM-5 - RT-4 - RM-5 - RT-4 - RM-5 - | 4 GRAND BOULEVARD 4 GRAND BOULEVARD 4 GRAND BOULEVARD 4 GRAND BOULEVARD 4 OAKLAND 4 OAKLAND 4 GRAND BOULEVARD 4 GRAND BOULEVARD 4 GRAND BOULEVARD 4 OAKLAND 3 DOUGLAS 5 GRAND BOULEVARD 4 GRAND BOULEVARD 6 GRAND BOULEVARD 7 GRAND BOULEVARD 9 GRAND BOULEVARD 1 GRAND BOULEVARD 1 GRAND BOULEVARD 1 GRAND BOULEVARD 2 GRAND BOULEVARD 3 OAKLAND 4 OAKLAND 4 OAKLAND 5 OAKLAND 5 OAKLAND 6 GRAND BOULEVARD 7 OAKLAND 7 OAKLAND 7 OAKLAND 8 GRAND BOULEVARD 9 OAKLAND 9 OAKLAND 9 GRAND BOULEVARD 9 OAKLAND | Partially Verified - Partially | 3/25/1983 - |
| 17-35-103-013-0000 20-03-419-037-0000 20-03-219-014-0000 17-27-201-006-0000 20-03-219-014-0000 17-37-201-006-0000 20-03-219-013-025-0000 17-35-101-075-0000 20-03-219-025-0000 17-34-410-008-0000 20-03-219-025-0000 17-34-410-007-0000 20-10-214-032-0000 20-10-214-032-0000 20-10-215-003-0000 20-10-215-003-0000 20-10-215-001-0000 17-34-410-017-0000 17-34-410-017-0000 17-34-410-017-0000 20-03-217-004-0000 20-03-215-004-0000 20-03-215-005-0000 20-03-215-005-0000 20-03-211-009-0000 20-03-211-009-0000 20-03-211-009-0000 20-03-211-009-0000 20-03-211-009-0000 20-03-225-011-0000 20-03-225-011-0000 20-03-225-011-0000 20-03-225-011-0000 20-03-225-011-0000 20-03-225-011-0000 20-03-217-033-0000 20-03-225-011-0000 20-03-225-011-0000 20-03-225-011-0000 20-03-217-033-0000 20-03-217-033-0000 20-03-217-033-0000 | 868 E OAKWOOD BLVD 664 E 46TH ST 3923 S VINCENNES AVE 709 E BOWEN AVE 2301 S DR MARTIN LUTHER KING JR DR 4141 S DREXEL BLVD 3800 S LAKE PARK AVE 4644 S EVANS AVE 706 E 42ND ST 3615 S ELLIS AVE 638 E 44TH ST 3613 S ELLIS AVE 2930 S ELLIS AVE 4823 S EVANS AVE 4823 S EVANS AVE 4823 S EVANS AVE 4850 S ST LAWRENCE AVE 4811 S LANGLEY AVE 4720 S EVANS AVE 309 S STATE ST 4304 S GREENWOOD AVE 3637 S ELLIS AVE 3713 S ELLIS AVE 4314 S EVANS AVE 728 E 37TH ST 3982 S ELLIS AVE 471 S LANGLEY AVE 475 S LANGLEY AVE 475 S LANGLEY AVE 475 S LANGLEY AVE 475 S DREXE BLVD 4533 S EVANS AVE 705 E 40TH ST 3975 S DREXE BLVD 4533 S EVANS AVE 4153 S LINGLEY AVE 4153 S LINGLEY AVE 4153 S LANGLEY AVE 4153 S LANGLEY AVE 4153 S LANGLEY AVE 4153 S CHAMPLAIN AVE 4153 C S CHAMPLAIN AVE 4153 S C S CHAMPLAIN AVE 4153 S S C CHAMPLAIN AVE 4165 S VINCENNES AVE | Owned by City | - RM-5 - RT-4 - PD 33 - RM-5 - PO 11: - RM-5 - PO 5-2 - RM-5 - RM | 4 GRAND BOULEVARD 4 GRAND BOULEVARD 4 GRAND BOULEVARD 4 GRAND BOULEVARD 4 OAKLAND 4 OAKLAND 4 GRAND BOULEVARD 4 GRAND BOULEVARD 4 GRAND BOULEVARD 4 OAKLAND 3 4 DOUGLAS 4 GRAND BOULEVARD 4 GRAND BOULEVARD 6 GRAND BOULEVARD 6 GRAND BOULEVARD 7 GRAND BOULEVARD 8 GRAND BOULEVARD 9 GRAND BOULEVARD 9 GRAND BOULEVARD 1 GRAND BOULEVARD 1 GRAND BOULEVARD 1 GRAND BOULEVARD 2 GRAND BOULEVARD 3 GRAND BOULEVARD 4 GRAND BOULEVARD 4 GRAND BOULEVARD 5 GRAND BOULEVARD 6 GRAND BOULEVARD 7 OAKLAND 7 OAKLAND 8 GRAND BOULEVARD 9 OAKLAND 9 GRAND BOULEVARD 9 OAKLAND 9 GRAND BOULEVARD | Partially Verified - Partially | 3/25/1983 - |
| 17-35-103-013-0000 20-03-219-010-02-0000 20-03-219-014-0000 17-27-201-006-0000 20-03-219-014-0000 17-35-101-075-0000 20-03-219-013-0000 20-03-219-025-0000 17-34-410-008-0000 20-03-219-025-0000 17-34-410-008-0000 20-03-40-401-0000 17-27-409-067-0000 20-10-210-033-0000 20-10-213-006-0000 20-10-213-006-0000 20-10-213-006-0000 20-10-213-006-0000 20-10-213-006-0000 20-10-213-006-0000 20-10-213-006-0000 20-10-213-006-0000 20-10-213-006-0000 20-10-213-006-0000 20-10-213-006-0000 20-03-410-0000 20-03-410-0000 20-03-410-0000 20-03-219-0000 20-03-219-0000 20-03-219-0000 20-03-219-0000 20-03-219-0000 20-03-219-0000 20-03-219-010-0000 20-03-219-010-0000 20-03-219-010-0000 20-03-219-010-0000 20-03-219-010-0000 20-03-219-010-0000 20-03-219-010-0000 20-03-219-010-0000 20-03-219-010-0000 20-03-219-010-0000 20-03-217-034-0000 20-03-217-034-0000 20-03-217-034-0000 | 868 E OAKWOOD BLVD 664 E 46TH ST 3923 S VINCENNES AVE 709 E BOWEN AVE 2301 S DR MARTIN LUTHER KING JR DR 4141 S DREXEL BLVD 3800 S LAKE PARK AVE 4644 S EVANS AVE 706 E 42ND ST 3615 S ELLIS AVE 638 E 44TH ST 3613 S ELLIS AVE 2930 S ELLIS AVE 4823 S EVANS AVE 4153 S VINCENNES AVE 4850 S ST LAWRENCE AVE 4850 S ST LAWRENCE AVE 4811 S LANGLEY AVE 4720 S EVANS AVE 3637 S ELLIS AVE 4720 S EVANS AVE 4720 S EVANS AVE 4721 S EVANS AVE 4725 S EVANS AVE 4720 S EVANS AVE 4720 S EVANS AVE 4720 S EVANS AVE 4721 S ELLIS AVE 4841 S LANGLEY AVE 4725 S ELLIS AVE 4847 S LALIS AVE 4847 S LANGLEY AVE 4517 S LAKE PARK AVE 705 E 40TH ST 3975 S DREXEL BLVD 4533 S EVANS AVE 4446 S UNIVERSITY AVE 4153 S LANGLEY AVE | Owned by City | - RM-5 - RT-4 - RM-5 - RM-5 - RM-5 - RM-5 - RM-5 - RM-5 - RT-4 - RM-5 - RT-4 - RM-5 - | 4 GRAND BOULEVARD 4 GRAND BOULEVARD 4 GRAND BOULEVARD 4 GRAND BOULEVARD 4 OAKLAND 4 OAKLAND 4 GRAND BOULEVARD 4 GRAND BOULEVARD 4 GRAND BOULEVARD 4 OAKLAND 3 DOUGLAS 4 GRAND BOULEVARD 6 GRAND BOULEVARD 7 GRAND BOULEVARD 9 GRAND BOULEVARD 1 GRAND BOULEVARD 1 GRAND BOULEVARD 1 GRAND BOULEVARD 2 OAKLAND 4 OAKLAND 4 OAKLAND 5 OAKLAND 5 OAKLAND 6 GRAND BOULEVARD 7 OAKLAND 7 OAKLAND 7 OAKLAND 8 GRAND BOULEVARD 9 OAKLAND 9 OAKLAND 9 GRAND BOULEVARD 9 OAKLAND 9 | Partially Verified - Partially | 3/25/1983 - |
| 17-35-103-013-0000 20-03-219-01-062-0000 20-03-219-014-0000 17-27-201-006-0000 20-03-219-014-0000 17-35-101-075-0000 20-03-219-025-0000 17-35-101-075-0000 20-03-219-025-0000 17-34-410-008-0000 20-03-219-025-0000 17-34-410-007-0000 17-27-409-067-0000 20-10-210-033-0000 20-10-210-033-0000 20-10-210-033-0000 20-10-210-033-0000 20-10-210-033-0000 20-10-210-033-0000 20-10-210-033-0000 20-10-210-033-0000 20-10-210-033-0000 20-10-210-033-0000 20-10-210-033-0000 20-10-210-033-0000 20-03-217-004-0000 20-03-217-0000 20-03-211-0000 20-03-211-0000 20-03-211-0000 20-03-219-010-0000 20-03-219-010-0000 20-03-219-010-0000 20-03-219-010-0000 20-03-219-010-0000 20-03-219-010-0000 20-03-219-010-0000 20-03-219-010-0000 20-03-217-035-0000 20-03-217-035-0000 20-03-217-035-0000 20-03-217-035-0000 20-03-217-035-0000 20-03-217-035-0000 20-03-217-035-0000 20-03-217-035-0000 20-03-217-035-0000 20-03-217-035-0000 20-03-217-035-0000 20-03-215-020-0000 | 868 E OAKWOOD BLVD 664 E 46TH ST 3923 S VINCENNES AVE 709 E BOWEN AVE 2301 S DR MARTIN LUTHER KING JR DR 4141 S DREXEL BLVD 3800 S LAKE PARK AVE 4644 S EVANS AVE 706 E 42ND ST 3615 S ELLIS AVE 638 E 44TH ST 3613 S ELLIS AVE 2930 S ELLIS AVE 4823 S EVANS AVE 4153 S VINCENNES AVE 4850 S ST LAWRENCE AVE 4850 S ST LAWRENCE AVE 4811 S LANGLEY AVE 4712 S EVANS AVE 4720 S EVANS AVE 4713 S ELLIS AVE 309 S STATE ST 3982 S ELLIS AVE 4314 S EVANS AVE 4314 S EVANS AVE 4314 S EVANS AVE 4315 S ELLIS AVE 4314 S EVANS AVE 4315 S ELLIS AVE 4314 S EVANS AVE 4315 S ELLIS AVE 4315 S EVANS AVE 4315 S ELLIS AVE 4315 S LAKELEY AVE 4517 S LAKE PARK AVE 705 E 40TH ST 105 E 41ST PL 1030 E 41ST PL 1030 E 41ST PL 1031 C 41ST PL 1032 E 41ST PL 1032 E 41ST PL 1033 E 5 VANS AVE 4046 S UNIVERSITY AVE 1030 E 41ST PL 1033 C 5 CHAMPLAIN AVE 4926 S FORRESTVILLE AVE 4145 S VINCENNES AVE 640 E 43RD ST 4000 S LAKE PARK AVE | Owned by City | - RM-5 - RT-4 - PD 33 - RM-5 - PO 13 - RM-5 - PO 13 - RM-5 | 4 GRAND BOULEVARD 4 GRAND BOULEVARD 4 GRAND BOULEVARD 4 OAKLAND 4 OAKLAND 4 GRAND BOULEVARD 4 OAKLAND 4 GRAND BOULEVARD 4 GRAND BOULEVARD 4 GRAND BOULEVARD 4 OAKLAND 3 DOUGLAS 5 GRAND BOULEVARD 4 GRAND BOULEVARD 4 GRAND BOULEVARD 6 GRAND BOULEVARD 7 GRAND BOULEVARD 7 GRAND BOULEVARD 8 GRAND BOULEVARD 9 GRAND BOULEVARD 9 GRAND BOULEVARD 1 GRAND BOULEVARD 1 OAKLAND 1 OAKLAND 1 OAKLAND 1 OAKLAND 1 OAKLAND 1 OAKLAND 1 GRAND BOULEVARD 1 GRAND BOULEVARD 2 GRAND BOULEVARD 3 GRAND BOULEVARD 4 OAKLAND 4 GRAND BOULEVARD 5 GRAND BOULEVARD 6 GRAND BOULEVARD 7 GRAND BOULEVARD 7 GRAND BOULEVARD 8 GRAND BOULEVARD 9 GRAND BOULEVARD | Partially Verified - Partially | 3/25/1983 - |
| 17-35-103-013-0000 20-03-219-016-20000 20-03-219-014-0000 17-27-201-006-0000 20-03-219-014-0000 17-35-101-075-0000 20-03-219-035-0000 17-35-101-075-0000 20-03-219-025-0000 17-34-410-008-0000 20-03-219-025-0000 17-34-410-007-0000 17-27-409-067-0000 20-10-214-032-0000 20-10-214-032-0000 20-10-210-033-0000 20-10-210-033-0000 20-10-210-033-0000 20-10-210-033-0000 20-10-210-033-0000 20-10-210-033-0000 20-10-210-033-0000 20-10-210-033-0000 20-10-210-033-0000 20-10-210-033-0000 20-10-210-033-0000 20-03-215-004-0000 20-03-215-005-0000 20-03-215-005-0000 20-03-219-010-0000 20-03-219-010-0000 20-03-219-010-0000 20-03-219-010-0000 20-03-219-010-0000 20-03-217-035-0000 20-03-217-035-0000 20-03-217-035-0000 20-03-217-035-0000 20-03-217-035-0000 20-03-225-010-0000 20-03-225-010-0000 20-03-225-010-0000 20-03-225-0000 20-03-225-0000 20-03-225-0000 20-03-225-0000 20-03-225-0000 20-03-225-0000 20-03-225-0000 20-03-225-0000 20-03-225-0000 20-03-225-0000 20-03-225-0000 20-03-225-0000 20-03-225-0000 20-03-225-0000 20-03-225-0000 20-03-225-0000 20-03-225-0000 20-03-225-0000 20-03-225-0000 20-03-225-0000 20-03-225-0000 20-03-225-0000 20-03-225-0000 20-03-225-0020 20-03-225-0000 20-03-225-0000 20-03-225-0000 20-03-225-0000 20-03-225-0000 20-03-225-0000 20-03-225-0000 20-03-225-0000 | 868 E OAKWOOD BLVD 664 E 46TH ST 3923 S VINCENNES AVE 709 E BOWEN AVE 2301 S DR MARTIN LUTHER KING JR DR 4141 S DREXEL BLVD 3800 S LAKE PARK AVE 4644 S EVANS AVE 706 E 42ND ST 3615 S ELLIS AVE 638 E 44TH ST 3613 S ELLIS AVE 2930 S ELLIS AVE 4823 S EVANS AVE 4153 S VINCENNES AVE 4850 S ST LAWRENCE AVE 4850 S ST LAWRENCE AVE 4811 S LANGLEY AVE 4720 S EVANS AVE 4720 S EVANS AVE 309 S STATE ST 3940 S S TERM STATE 3982 S ELLIS AVE 4314 S EVANS AVE 4314 S EVANS AVE 4315 LANGLEY AVE 4314 S EVANS AVE 4315 S S LUIS AVE 4315 S S S T LAWRENCE AVE 4315 S S S S T LAWRENCE AVE 4315 S S S T LAWRENCE AVE 4315 S EVANS AVE 4316 S EVANS AVE 4316 S EVANS AVE 4317 S ELLIS AVE 4317 S D EKEKE BLVD 4531 S LAKE PARK AVE 705 E 40TH ST 3975 S DREXEL BLVD 4533 S LANGLEY AVE 4135 S LANGLEY AVE 1030 E 41ST PL 4237 S CHAMPLAIN AVE 4926 S FORRESTVILLE AVE 4145 S VINCENNES AVE 640 E 43RD ST 4000 S LAKE PARK AVE 4610 S LANGLEY AVE 4610 S LANGLEY AVE | Owned by City | - RM-5 - RT-4 - PD 33 - RM-5 - PO 12 - RM-5 - PO 12 - RM-5 - RT-4 - RT-4 - RM-5 - RT-4 - RM-5 - RT-4 - RT-5 - RT-4 - RT-5 - RT-4 - RT-5 - RT-4 - RT-4 - RT-4 - RT-4 - RT-4 - RT-4 - RT-5 - RT-4 - RT-5 - RT-4 - RT-5 - RT-4 - RT-4 - RT-5 - RT-5 - RT-5 - RT-6 - RT-7 | 4 GRAND BOULEVARD 4 GRAND BOULEVARD 4 GRAND BOULEVARD 4 GRAND BOULEVARD 4 OAKLAND 4 OAKLAND 4 GRAND BOULEVARD 4 GRAND BOULEVARD 6 GRAND BOULEVARD 6 GRAND BOULEVARD 7 GRAND BOULEVARD 8 GRAND BOULEVARD 9 GRAND BOULEVARD 9 GRAND BOULEVARD 9 GRAND BOULEVARD 1 GRAND BOULEVARD 1 GRAND BOULEVARD 1 GRAND BOULEVARD 1 GRAND BOULEVARD 2 GRAND BOULEVARD 3 GRAND BOULEVARD 4 GRAND BOULEVARD 5 GRAND BOULEVARD 6 GRAND BOULEVARD 7 GRAND BOULEVARD 8 GRAND BOULEVARD 9 GRAND BOULEVARD | Partially Verified - Partially | 3/25/1983 - |
| 17-35-103-013-0000 20-03-219-016-2000 20-03-219-014-0000 17-27-201-006-0000 20-03-219-014-0000 17-37-201-006-0000 20-03-219-014-0000 20-03-219-025-0000 17-34-31-01-075-0000 20-03-219-025-0000 17-34-410-008-0000 20-03-219-025-0000 20-10-214-032-0000 20-10-214-032-0000 20-10-210-033-0000 20-10-210-033-0000 20-10-215-001-0000 20-10-215-001-0000 21-34-321-004-0000 20-03-217-004-0000 20-03-217-004-0000 20-03-215-001-0000 17-34-410-017-0000 20-03-013-038-0000 17-35-101-007-0000 20-10-213-018-0000 20-03-211-019-0000 20-03-211-019-0000 20-03-211-019-0000 20-03-219-011-0000 20-03-225-014-0000 20-03-225-014-0000 20-03-225-014-0000 20-03-225-014-0000 20-03-217-034-0000 20-03-217-034-0000 20-03-217-034-0000 20-03-217-034-0000 20-03-217-034-0000 20-03-217-034-0000 20-03-217-034-0000 20-03-219-010-0000 20-03-219-010-0000 20-03-219-010-0000 20-03-219-010-0000 20-03-219-010-0000 20-03-219-010-0000 | 868 E OAKWOOD BLVD 664 E 46TH ST 3923 S VINCENNES AVE 709 E BOWEN AVE 2301 S DR MARTIN LUTHER KING JR DR 4141 S DREXEL BLVD 3800 S LAKE PARK AVE 4644 S EVANS AVE 706 E 42ND ST 3615 S ELLIS AVE 638 E 44TH ST 3613 S ELLIS AVE 2930 S ELLIS AVE 4823 S EVANS AVE 4823 S EVANS AVE 4823 S EVANS AVE 4823 S EVANS AVE 4850 S ST LAWRENCE AVE 4811 S LANGLEY AVE 4871 S STATE ST 4304 S GREENWOOD AVE 3637 S ELLIS AVE 3713 S ELLIS AVE 4314 S EVANS AVE 720 S EVANS AVE 7313 S ELLIS AVE 7313 S ELLIS AVE 4314 S EVANS AVE 7313 S ELLIS AVE 4314 S EVANS AVE 7313 S ELLIS AVE 4314 S EVANS AVE 7313 S ELLIS AVE 4315 S LANGLEY AVE 4517 S LAKE PARK AVE 705 E 40TH ST 706 E 40TH ST 706 E 40TH ST 707 E 40TH EVENT | Owned by City | - RM-5 - RT-4 - P33-3 - RM-5 - P05-2 - RM-5 | 4 GRAND BOULEVARD 4 GRAND BOULEVARD 4 GRAND BOULEVARD 4 GRAND BOULEVARD 4 OAKLAND 4 OAKLAND 4 GRAND BOULEVARD 4 GRAND BOULEVARD 4 GRAND BOULEVARD 4 OAKLAND 3 DOUGLAS 4 GRAND BOULEVARD 4 GRAND BOULEVARD 6 GRAND BOULEVARD 6 GRAND BOULEVARD 7 GRAND BOULEVARD 8 GRAND BOULEVARD 9 GRAND BOULEVARD 9 GRAND BOULEVARD 1 GRAND BOULEVARD 1 GRAND BOULEVARD 1 GRAND BOULEVARD 2 GRAND BOULEVARD 3 GRAND BOULEVARD 4 GRAND BOULEVARD 5 GRAND BOULEVARD 6 GRAND BOULEVARD 7 OAKLAND 7 OAKLAND 7 OAKLAND 8 GRAND BOULEVARD 9 OAKLAND 9 GRAND BOULEVARD 9 OAKLAND 9 GRAND BOULEVARD 9 OAKLAND | Partially Verified - Partially | 3/25/1983 - |
| 17-35-103-013-0000 20-03-219-014-0000 20-03-219-014-0000 17-27-201-006-0000 20-03-219-014-0000 17-35-101-075-0000 20-03-219-013-0000 20-03-219-025-0000 17-34-410-008-0000 20-03-219-025-0000 17-34-410-008-0000 20-03-40-041-0000 20-10-21-03-0000 20-10-21-03-0000 20-10-21-03-0000 20-10-21-03-0000 20-10-21-03-0000 20-10-21-03-0000 20-10-21-03-0000 20-10-21-03-0000 20-10-21-03-0000 20-10-21-03-0000 20-10-21-03-0000 20-10-21-03-0000 20-10-21-03-0000 20-10-21-03-0000 20-10-21-03-0000 20-10-21-03-0000 20-10-21-03-0000 20-10-21-03-0000 20-10-21-03-0000 20-10-21-03-0000 20-03-21-010-0000 20-03-21-010-0000 20-03-21-010-0000 20-03-21-010-0000 20-03-21-010-0000 20-03-21-010-0000 20-03-21-010-0000 20-03-21-010-0000 20-03-21-010-0000 20-03-21-010-0000 20-03-21-010-0000 20-03-21-010-0000 20-03-21-010-0000 20-03-21-010-0000 20-03-21-010-0000 20-03-21-010-0000 20-03-21-010-0000 20-03-21-010-0000 20-03-21-010-0000 20-03-21-010-0000 20-03-21-010-0000 20-03-21-010-0000 20-03-21-010-0000 20-03-21-010-0000 20-03-21-010-0000 20-03-21-010-0000 20-03-21-010-0000 20-03-21-010-0000 20-03-21-010-0000 20-03-21-010-0000 20-03-21-010-0000 20-03-21-010-0000 20-03-21-010-0000 20-03-21-010-0000 20-03-21-010-0000 | 868 E OAKWOOD BLVD 664 E 46TH ST 3923 S VINCENNES AVE 709 E BOWEN AVE 2301 S DR MARTIN LUTHER KING JR DR 4141 S DREXEL BLVD 3800 S LAKE PARK AVE 4644 S EVANS AVE 706 E 42ND ST 3615 S ELLIS AVE 638 E 44TH ST 3613 S ELLIS AVE 2930 S ELLIS AVE 4823 S EVANS AVE 4153 S VINCENNES AVE 4850 S ST LAWRENCE AVE 4811 S LANGLEY AVE 4720 S EVANS AVE 4720 S EVANS AVE 4314 S EVANS AVE 4721 S EVANS AVE 4722 S ELLIS AVE 4723 S EVANS AVE 4724 S EVANS AVE 4725 E EVANS AVE 4726 S EVANS AVE 473 S LANGLEY AVE 473 S CHAMPLAIN AVE 4736 S FORRESTYNILE AVE 4746 S UNIVENSEN AVE 4746 E 49TH ST 473 S LANGLEY AVE 473 S LANGLEY AVE 473 S LANGLEY AVE | Owned by City | - RM-5 - RT-4 - PD 33 - RM-5 - RM-5 - RM-5 - RM-5 - RM-5 - RT-4 - RM-5 - RT-4 - RM-5 - PO 13 - RM-5 - RT-4 - RM-5 | 4 GRAND BOULEVARD 4 GRAND BOULEVARD 4 GRAND BOULEVARD 4 GRAND BOULEVARD 4 OAKLAND 4 OAKLAND 4 GRAND BOULEVARD 4 GRAND BOULEVARD 4 GRAND BOULEVARD 4 GRAND BOULEVARD 4 OAKLAND 3 DOUGLAS 5 GRAND BOULEVARD 4 GRAND BOULEVARD 4 GRAND BOULEVARD 6 GRAND BOULEVARD 7 GRAND BOULEVARD 7 GRAND BOULEVARD 8 GRAND BOULEVARD 9 GRAND BOULEVARD 9 GRAND BOULEVARD 1 OAKLAND 1 GRAND BOULEVARD 1 GRAND BOULEVARD 1 OAKLAND 1 GRAND BOULEVARD 2 GRAND BOULEVARD 2 GRAND BOULEVARD 3 GRAND BOULEVARD 4 GRAND BOULEVARD 4 GRAND BOULEVARD 5 GRAND BOULEVARD 5 GRAND BOULEVARD 6 GRAND BOULEVARD 7 GRAND BOULEVARD 7 GRAND BOULEVARD 8 GRAND BOULEVARD 9 GRAND BOULEVARD | Partially Verified - | 3/25/1983 - |
| 17-35-103-013-0000 20-03-219-016-2000 20-03-219-014-0000 17-27-201-006-0000 20-03-219-014-0000 17-35-101-075-0000 20-03-219-035-0000 17-35-101-075-0000 20-03-219-025-0000 17-34-410-008-0000 20-03-219-025-0000 17-34-410-007-0000 20-10-214-032-0000 20-10-214-032-0000 20-10-210-033-0000 20-10-210-033-0000 20-10-210-033-0000 20-10-210-033-0000 20-10-210-033-0000 20-10-210-033-0000 20-10-210-033-0000 20-10-210-033-0000 20-10-210-033-0000 20-10-210-033-0000 20-10-210-033-0000 20-10-210-033-0000 20-03-215-001-0000 20-03-215-001-0000 20-03-211-001-0000 20-03-211-001-0000 20-03-210-0000 20-03-211-0000 20-03-211-0000 20-03-211-0000 20-03-211-0000 20-03-211-0000 20-03-211-0000 20-03-211-0000 20-03-211-0000 20-03-211-0000 20-03-211-0000 20-03-211-0000 20-03-211-0000 20-03-211-0000 20-03-211-0000 20-03-211-0000 20-03-211-0000 20-03-211-0000 20-03-211-0000 20-03-211-0000 20-03-211-0000 20-03-211-0000 20-03-211-0000 20-03-211-0000 20-03-211-0000 20-03-211-0000 20-03-211-0000 20-03-211-0000 20-03-211-0000 20-03-211-0000 20-03-211-0000 20-03-211-0000 20-03-211-0000 20-03-211-0000 20-03-211-0000 20-03-211-0000 20-03-211-0000 20-03-211-0000 20-03-211-0000 20-03-211-0000 | 868 E OAKWOOD BLVD 664 E 46TH ST 3923 S VINCENNES AVE 709 E BOWEN AVE 2301 S DR MARTIN LUTHER KING JR DR 4141 S DREXEL BLVD 3800 S LAKE PARK AVE 4644 S EVANS AVE 706 E 42ND ST 3615 S ELLIS AVE 638 E 44TH ST 3613 S ELLIS AVE 2930 S ELLIS AVE 4823 S EVANS AVE 4153 S VINCENNES AVE 4850 S ST LAWRENCE AVE 4811 S LANGLEY AVE 4720 S EVANS AVE 309 S STATE ST 3043 S GREENWOOD AVE 3637 S ELLIS AVE 4314 S EVANS AVE 4314 S EVANS AVE 4314 S EVANS AVE 4315 S LANGLEY AVE 4314 S EVANS AVE 4315 S LANGLEY AVE 4314 S EVANS AVE 4315 S LANGLEY AVE 4315 S LANGLEY AVE 4315 S LANGLEY AVE 4315 S LANGLEY AVE 4517 S LAKE PARK AVE 705 E 40TH ST 3982 S ELLIS AVE 4415 S LANGLEY AVE 4415 S LANGLEY AVE 4517 S LAKE PARK AVE 705 E 40TH ST 10375 S DREXEL BLVD 4533 S EVANS AVE 4446 S LINIVERSITY AVE 4135 S LANGLEY AVE 1030 E 41ST PL 4237 S CHAMPLAIN AVE 4926 S FORRESTVILLE AVE 4145 S VINCENNES AVE 6400 E 41ST PL 4237 S CHAMPLAIN AVE 4926 S FORRESTVILLE AVE 4145 S LINICENNES AVE 6401 S LANGLEY AVE 4610 S LANGLEY AVE 4613 S LANGLEY AVE 4613 S LANGLEY AVE 4613 S LANGLEY AVE 4633 S LANGLEY AVE 4638 S EVANS AVE | Owned by City | - RM-5 - RT-4 - PD 33 - RM-5 - PD 11: - RM-5 - POS-2 - RM-5 - RT-4 - RT- | 4 GRAND BOULEVARD 4 GRAND BOULEVARD 4 GRAND BOULEVARD 4 GRAND BOULEVARD 4 OAKLAND 4 OAKLAND 4 GRAND BOULEVARD 4 GRAND BOULEVARD 4 OAKLAND 6 GRAND BOULEVARD 6 GRAND BOULEVARD 7 GRAND BOULEVARD 8 GRAND BOULEVARD 9 GRAND BOULEVARD 9 GRAND BOULEVARD 1 GRAND BOULEVARD 1 GRAND BOULEVARD 1 GRAND BOULEVARD 1 GRAND BOULEVARD 2 GRAND BOULEVARD 3 GRAND BOULEVARD 4 GRAND BOULEVARD 5 GRAND BOULEVARD 6 GRAND BOULEVARD 7 GRAND BOULEVARD 8 GRAND BOULEVARD 9 GRAND BOULEVARD 9 GRAND BOULEVARD 1 OAKLAND 1 GRAND BOULEVARD | Partially Verified - Partially | 3/25/1983 - |
| 17-35-103-013-0000 20-03-219-014-0000 20-03-219-014-0000 17-27-201-006-0000 20-03-219-014-0000 17-35-101-075-0000 20-03-219-013-0000 20-03-219-025-0000 17-34-410-008-0000 20-03-219-025-0000 17-34-410-008-0000 20-03-40-041-0000 20-10-21-03-0000 20-10-21-03-0000 20-10-21-03-0000 20-10-21-03-0000 20-10-21-03-0000 20-10-21-03-0000 20-10-21-03-0000 20-10-21-03-0000 20-10-21-03-0000 20-10-21-03-0000 20-10-21-03-0000 20-10-21-03-0000 20-10-21-03-0000 20-10-21-03-0000 20-10-21-03-0000 20-10-21-03-0000 20-10-21-03-0000 20-10-21-03-0000 20-10-21-03-0000 20-10-21-03-0000 20-03-21-010-0000 20-03-21-010-0000 20-03-21-010-0000 20-03-21-010-0000 20-03-21-010-0000 20-03-21-010-0000 20-03-21-010-0000 20-03-21-010-0000 20-03-21-010-0000 20-03-21-010-0000 20-03-21-010-0000 20-03-21-010-0000 20-03-21-010-0000 20-03-21-010-0000 20-03-21-010-0000 20-03-21-010-0000 20-03-21-010-0000 20-03-21-010-0000 20-03-21-010-0000 20-03-21-010-0000 20-03-21-010-0000 20-03-21-010-0000 20-03-21-010-0000 20-03-21-010-0000 20-03-21-010-0000 20-03-21-010-0000 20-03-21-010-0000 20-03-21-010-0000 20-03-21-010-0000 20-03-21-010-0000 20-03-21-010-0000 20-03-21-010-0000 20-03-21-010-0000 20-03-21-010-0000 20-03-21-010-0000 | 868 E OAKWOOD BLVD 664 E 46TH ST 3923 S VINCENNES AVE 709 E BOWEN AVE 2301 S DR MARTIN LUTHER KING JR DR 4141 S DREXEL BLVD 3800 S LAKE PARK AVE 4644 S EVANS AVE 706 E 42ND ST 3615 S ELLIS AVE 638 E 44TH ST 3613 S ELLIS AVE 2930 S ELLIS AVE 4823 S EVANS AVE 4153 S VINCENNES AVE 4850 S ST LAWRENCE AVE 4811 S LANGLEY AVE 4720 S EVANS AVE 4720 S EVANS AVE 4314 S EVANS AVE 4721 S EVANS AVE 4722 S ELLIS AVE 4723 S EVANS AVE 4724 S EVANS AVE 4725 E EVANS AVE 4726 S EVANS AVE 473 S LANGLEY AVE 473 S CHAMPLAIN AVE 4736 S FORRESTYNILE AVE 4746 S UNIVENSEN AVE 4746 E 49TH ST 473 S LANGLEY AVE 473 S LANGLEY AVE 473 S LANGLEY AVE | Owned by City | - RM-5 - RT-4 - PD 33 - RM-5 - RM-5 - RM-5 - RM-5 - RM-5 - RT-4 - RM-5 - RT-4 - RM-5 - PO 13 - RM-5 - RT-4 - RM-5 | 4 GRAND BOULEVARD 4 GRAND BOULEVARD 4 GRAND BOULEVARD 4 GRAND BOULEVARD 4 OAKLAND 4 OAKLAND 4 GRAND BOULEVARD 4 GRAND BOULEVARD 4 GRAND BOULEVARD 4 GRAND BOULEVARD 4 OAKLAND 3 DOUGLAS 5 GRAND BOULEVARD 4 GRAND BOULEVARD 4 GRAND BOULEVARD 6 GRAND BOULEVARD 7 GRAND BOULEVARD 7 GRAND BOULEVARD 8 GRAND BOULEVARD 9 GRAND BOULEVARD 9 GRAND BOULEVARD 1 OAKLAND 1 GRAND BOULEVARD 1 GRAND BOULEVARD 1 OAKLAND 1 GRAND BOULEVARD 2 GRAND BOULEVARD 2 GRAND BOULEVARD 3 GRAND BOULEVARD 4 GRAND BOULEVARD 4 GRAND BOULEVARD 5 GRAND BOULEVARD 5 GRAND BOULEVARD 6 GRAND BOULEVARD 7 GRAND BOULEVARD 7 GRAND BOULEVARD 8 GRAND BOULEVARD 9 GRAND BOULEVARD | Partially Verified - | 3/25/1983 - |

| 20-03-419-051-0000 | 4542 S EVANS AVE | Owned by City - | RT-4 | 4 GRAND BOULEVARD | Partially Verified | - | - |
|-------------------------------------------------------------------------------------------------------------------------------------------------------------------------------------------------------------------------------------------------------------------------------------------------------------------------------------------------------------------------------------------------------------------------------------------------------------------------------------------------------------------------------------------------------------------------------------------------------------------------------------------------------------------------------------------------------------------------------------------------------------------------------------------------------------------------------------------------------------------------------------------------------------------------------------------------------------------------------------------------------------------------------------------------------------------------------------------------------------------------------------------------------------------------------------------------------------------------------------------------------------------------------------------------------------------------------------------------------------------------------------------------------------------------------------------------------------------------------------------------------------------------------------------------------------------------------------------------------------------------------------------------------------------------------------------------------------------------------------------------------------------------------------------------------------------------------------------------------------------------------------------------------------------------------------------------------------------------------------------------------------------------------------------------------------------------------------------------------------------------------|--------------------------------------------------------------------------------------------------------------------------------------------------------------------------------------------------------------------------------------------------------------------------------------------------------------------------------------------------------------------------------------------------------------------------------------------------------------------------------------------------------------------------------------------------------------------------------------------------------------------------------------------------------------------------------------------------------------------------------------------------------------------------------------------------------------------------------------------------------------------------------------------------------------------------------------------------------------------------------------------------------------------------------------------------------------------------------------------------------------------------------------------------------------------------------------------------------------------------------------------------------------------------------------------------------------------------------------------------------------------------------------------------------------------------------------------------------------------------------------------------------------------------------------------------------------------------------------------------------------------------------------------------------------------------------------------------------------------------------------------------------------------------------------------------------------------------------------------------------------------------------------------------------------------------------------------------------------------------------------------------------------------------------------------------------------------------------------------------------------------------------|-----------------------------------------------------------------------------------------------------------------------------------------------------------------------------------------------------------------------------------------------------------------------------------------------------------------------------------------------------------------------------------------------------------------------------------------------------------------------------------------------------------------------------------------------------------------------------------------------------------------------------------------------------------------------------------------------------------------------------------------------------------------------------------------------------------------------------------------------------------------------------------------------------------------------------------------------------------------------------------------------------------------------------------------------------------------------------------------------------------------------------------------------------------------------------------------------------------------------------------------------------------------------------------------------------------------------------------------|---------------------------------------------------------------------------------------------------------------------------------------------------------------------------------------------------------------------------------------------------------------------------------------------------------------------------------------------------|--------------------------------------------------------------------------------------------------------------------------------------------------------------------------------------------------------------------------------------------------------------------------------------------------------------------------------------------------------------------------------------------------------------------------------------------------------------------------------------------------------------------------------------------------------------------------------------------------------------------------------------------------------------------------------------------------------------------------------------------------------------------------------------------------------------------------------------------------------------------------------------------------------------------------------------------------------------------------------------------------------------------------------------------------------------------------------------------------------------------------------------------------------------------------------------------------------------------------------------------------------------------------------------------------------------------------------------------------------------------------------------------------------------------------------------------------------------------------------------------------------------------------------------------------------------------------------------------------------------------------------------------------------------------------------------------------------------------------------------------------------------------------------------------------------------------------------------------------------------------------------------------------------------------------------------------------------------------------------------------------------------------------------------------------------------------------------------------------------------------------------|--------------------------------------------------------------------------------------------------------------------------------------------------------------------------------------------------------------------------------------------------------------------------------------------------------------------------------------------------------------------------------------------------------------------------------------------------------------------------------------------------------------------------------------------------------------------------------------------------------------------------------------------------------------------------------------------------------------------------------------------------------------------------------------------------------------------------------------------------------------------------------------------------------------------------------------------------------------------------------------------------------------------------------------------|----------------------------|-------------------------------------------------------------------------------------------------------------------------------------------------------------------------------------------------------------|
| 20-03-425-024-0000 20-03-405-012-0000 | 4636 S CHAMPLAIN AVE 4333 S LANGLEY AVE | Owned by City - Owned by City - | RT-4 RT-4 | 4 GRAND BOULEVARD 4 GRAND BOULEVARD | Partially Verified Partially Verified | - | - |
| 20-03-427-004-0000 | 4611 S LANGLEY AVE | Owned by City - | RT-4 | 4 GRAND BOULEVARD | Partially Verified | - | - |
| 20-23-224-005-0000 | 1363 E MARQUETTE RD | Owned by City - | RT-4 | 5 WOODLAWN | Unverified | _ | _ |
| 20-23-412-023-0000 | 6947 S DORCHESTER AVE | Owned by City - | RT-4 | 5 SOUTH SHORE | Unverified | - | - |
| 20-23-217-020-0000 | 1536 E 65TH ST | Owned by City - | PD 894 | 5 WOODLAWN | Partially Verified | 11/21/1892 | - |
| 20-23-204-005-0000 | 6407 S BLACKSTONE AVE | Owned by City - | PD 894 | 5 WOODLAWN | Verified | | 10/22/1979 - |
| 20-23-226-003-0000 | 1513 E MARQUETTE RD | Owned by City - | RM-5 | 5 WOODLAWN | Verified | | 12/17/1996 - |
| 20-23-226-019-0000 | 1521 E 66TH PL | Owned by City - | RM-5 | 5 WOODLAWN | Verified | | 3/2/1977 - |
| 20-23-204-008-0000 | 6413 S BLACKSTONE AVE | Owned by City - | PD 894 | 5 WOODLAWN | Verified | | 8/14/1978 - |
| 20-23-220-021-0000 | 1430 E MARQUETTE RD | Owned by City - | RM-5 | 5 WOODLAWN | Unverified | - | - |
| 20-23-412-021-0000 | 6943 S DORCHESTER AVE | Owned by City - | RT-4 | 5 SOUTH SHORE | Unverified | - | - |
| 20-24-424-022-0000 | 7038 S PAXTON AVE | Owned by City - | RM-5 | 5 SOUTH SHORE | Unverified | - | - |
| 20-23-407-001-0000 | 6801 S DANTE AVE | Owned by City - | RT-4 | 5 SOUTH SHORE | Unverified | - | - |
| 20-24-428-006-0000 | 2216 E 71ST ST | Owned by City - | B1-3 | 5 SOUTH SHORE | Unverified | - | - |
| 20-23-225-005-0000 | 1421 E MARQUETTE RD | Owned by City - | RM-5 | 5 WOODLAWN | Unverified | - | - |
| 20-23-226-022-0000 | 1527 E 66TH PL | Owned by City - | RM-5 | 5 WOODLAWN | Unverified | - | - |
| 20-26-120-026-0000 | 7339 S SOUTH CHICAGO AVE | Owned by City - | B3-2 | 5 GREATER GRAND CROSSING | Unverified | - | - |
| 20-23-125-010-0000 20-23-415-007-0000 | 6651 S GREENWOOD AVE 1510 E 69TH PL | Owned by City - Owned by City - | RM-5 RT-4 | 5 WOODLAWN 5 SOUTH SHORE | Unverified Unverified | - | - |
| 20-23-417-008-0000 | 1469 E 69TH PL | Owned by City - | RT-4 | 5 SOUTH SHORE | Unverified | - | - |
| 20-23-418-004-0000 | 1515 E 69TH PL | Owned by City - | RT-4 | 5 SOUTH SHORE | Unverified | - | |
| 20-23-423-034-0000 | 7046 S HARPER AVE | Owned by City - | RT-4 | 5 SOUTH SHORE | Unverified | - | _ |
| 20-24-316-062-0000 | 6941 S STONY ISLAND AVE | Owned by City - | C1-2 | 5 SOUTH SHORE | Verified | | 3/30/2001 - |
| 20-26-412-010-0000 | 7653 S SOUTH CHICAGO AVE | Owned by City - | C1-2 | 5 SOUTH SHORE | Verified | | 3/16/1995 - |
| 20-23-405-012-0000 | 1500 E 68TH ST | Owned by City - | RM-5 | 5 SOUTH SHORE | Verified | | 6/24/1997 - |
| 20-23-116-014-0000 | 6506 S GREENWOOD AVE | Owned by City - | RT-4 | 5 WOODLAWN | Unverified | - | - |
| 20-23-412-026-0000 | 6955 S DORCHESTER AVE | Owned by City - | RT-4 | 5 SOUTH SHORE | Unverified | - | - |
| 20-23-412-022-0000 | 6945 S DORCHESTER AVE | Owned by City - | RT-4 | 5 SOUTH SHORE | Unverified | - | - |
| 20-23-412-024-0000 | 6951 S DORCHESTER AVE | Owned by City - | RT-4 | 5 SOUTH SHORE | Unverified | - | - |
| 20-24-324-026-0000 | 1656 E 71ST ST | Owned by City - | C2-2 | 5 SOUTH SHORE | Unverified | - | - |
| 20-23-225-010-0000 | 1400 E 66TH PL | Owned by City - | RM-5 | 5 WOODLAWN | Unverified | - | - |
| 20-11-419-041-0000 | 5330 S LAKE PARK AVE | Owned by City - | B3-3 | 5 HYDE PARK | Unverified | - | - |
| 20-23-416-026-0000 | 1426 E 70TH ST | Owned by City - | RT-4 | 5 SOUTH SHORE | Unverified | - | - |
| 20-23-420-016-0000 | 7053 S KIMBARK AVE | Owned by City - | RS-3 | 5 GREATER GRAND CROSSING | Unverified | - | - |
| 20-23-421-007-0000 | 7016 S DORCHESTER AVE | Owned by City - | RT-4 | 5 SOUTH SHORE | Unverified | - | - |
| 20-23-424-006-0000 | 7015 S HARPER AVE | Owned by City - | RT-4 | 5 SOUTH SHORE | Unverified | - | - |
| 20-26-102-028-0000 | 7122 S ELLIS AVE | Owned by City - | RS-3 | 5 GREATER GRAND CROSSING | Unverified | - | 40/25/4006 |
| 20-23-219-015-0000 20-24-423-018-0000 | 1510 E 65TH PL | Owned by City - | RM-5 RM-5 | 5 WOODLAWN | Verified | | 10/25/1996 - |
| 20-24-423-018-0000 | 7021 S MERRILL AVE 1341 E 75TH ST | Owned by City - Owned by City - | B3-2 | 5 SOUTH SHORE | Verified Partially Verified | | 1/29/1982 - 9/2/1970 - |
| 20-23-408-020-0000 | 6840 S STONY ISLAND AVE | | B3-2 B3-3 | 5 SOUTH SHORE 5 SOUTH SHORE | Verified | | 9/1/2009 - |
| 20-23-401-015-0000 | 6746 S DORCHESTER AVE | Owned by City - Owned by City - | RT-4 | 5 SOUTH SHORE | Unverified | _ | 3/1/2003 - |
| 20-23-401-013-0000 | 6846 S STONY ISLAND AVE | Owned by City - | B3-3 | 5 SOUTH SHORE | Unverified | _ | _ |
| 20-23-414-002-0000 | 1447 E 69TH ST | Owned by City - | RT-4 | 5 SOUTH SHORE | Unverified | - | _ |
| 20-23-124-016-0000 | 6616 S GREENWOOD AVE | Owned by City - | RM-5 | 5 WOODLAWN | Unverified | _ | _ |
| 20-23-217-022-0000 | 6406 S STONY ISLAND AVE | Owned by City - | B3-5 | 5 WOODLAWN | Verified | | 7/29/1999 - |
| 20-23-412-017-0000 | 6927 S DORCHESTER AVE | Owned by City - | RT-4 | 5 SOUTH SHORE | Unverified | - | - |
| | | | | | | | 0/4/2000 |
| 20-23-408-019-0000 | 6830 S STONY ISLAND AVE | Owned by City - | B3-3 | 5 SOUTH SHORE | Verified | | 9/1/2009 - |
| 20-23-408-019-0000 20-15-104-008-0000 | 6830 S STONY ISLAND AVE 5500 S UNIVERSITY AVE | Owned by City - Owned by City - | B3-3 PD 43 | 5 SOUTH SHORE 5 HYDE PARK | Verified Verified | | 9/25/1996 - |
| | | | | | | | |
| 20-15-104-008-0000 | 5500 S UNIVERSITY AVE | Owned by City - | PD 43 | 5 HYDE PARK | Verified | | 9/25/1996 - |
| 20-15-104-008-0000 20-23-413-014-0000 | 5500 S UNIVERSITY AVE 1429 E 69TH ST | Owned by City - Owned by City - | PD 43 RT-4 | 5 HYDE PARK 5 SOUTH SHORE | Verified Verified | - | 9/25/1996 - 4/17/1985 - |
| 20-15-104-008-0000 20-23-413-014-0000 20-23-226-021-0000 | 5500 S UNIVERSITY AVE 1429 E 69TH ST 1525 E 66TH PL | Owned by City - Owned by City - Owned by City - | PD 43 RT-4 RM-5 | 5 HYDE PARK 5 SOUTH SHORE 5 WOODLAWN | Verified Verified Partially Verified | - | 9/25/1996 - 4/17/1985 - |
| 20-15-104-008-0000 20-23-413-014-0000 20-23-226-021-0000 20-23-220-018-0000 20-26-102-039-0000 20-26-102-040-0000 | 5500 S UNIVERSITY AVE 1429 E 69TH ST 1525 E 66TH PL 1420 E MARQUETTE RD 7152 S ELLIS AVE 7154 S ELLIS AVE | Owned by City - | PD 43 RT-4 RM-5 RM-5 RS-3 RS-3 | 5 HYDE PARK 5 SOUTH SHORE 5 WOODLAWN 5 WOODLAWN 5 GREATER GRAND CROSSING 5 GREATER GRAND CROSSING | Verified Verified Partially Verified Unverified Unverified Unverified | - - - | 9/25/1996 - 4/17/1985 - |
| 20-15-104-008-0000 20-23-413-014-0000 20-23-226-021-0000 20-23-220-018-0000 20-26-102-039-0000 20-26-102-040-0000 20-23-414-003-0000 | 5500 S UNIVERSITY AVE 1429 E 69TH 5T 1525 E 66TH PL 1420 E MARQUETTE RD 7152 S ELLIS AVE 7154 S ELLIS AVE 1449 E 69TH ST | Owned by City - | PD 43 RT-4 RM-5 RM-5 RS-3 RS-3 RT-4 | 5 HYDE PARK 5 SOUTH SHORE 5 WOODLAWN 5 WOODLAWN 6 GREATER GRAND CROSSING 6 GREATER GRAND CROSSING 5 SOUTH SHORE | Verified Verified Partially Verified Unverified Unverified Unverified Unverified Unverified | - - - - | 9/25/1996 - 4/17/1985 - |
| 20-15-104-008-0000 20-23-413-014-0000 20-23-226-021-0000 20-26-102-039-0000 20-26-102-040-0000 20-23-414-003-0000 20-23-227-003-0000 | 5500 S UNIVERSITY AVE 1429 E 69TH ST 1525 E 66TH PL 1420 E MARQUETTE RD 7152 S ELLIS AVE 7154 S ELLIS AVE 1449 E 69TH ST 1408 E 66TH PL | Owned by City - | PD 43 RT-4 RM-5 RM-5 RS-3 RS-3 RT-4 RM-5 | 5 HYDE PARK 5 SOUTH SHORE 5 WOODLAWN 5 WOODLAWN 5 GREATER GRAND CROSSING 5 GREATER GRAND CROSSING 5 SOUTH SHORE 5 WOODLAWN | Verified Verified Partially Verified Unverified Unverified Unverified Unverified Unverified | - - - - | 9/25/1996 - 4/17/1985 - |
| 20-15-104-008-0000 20-23-413-0114-0000 20-23-226-021-0000 20-23-220-018-0000 20-26-102-039-0000 20-26-102-040-0000 20-23-414-003-0000 20-23-227-003-0000 20-26-401-019-0000 | 5500 S UNIVERSITY AVE 1429 E 69TH ST 1525 E 66TH PL 1420 E MARQUETTE RD 7152 S ELLIS AVE 7154 S ELLIS AVE 1449 E 69TH ST 1408 E 66TH PL 1310 E 76TH ST | Owned by City - | PD 43 RT-4 RM-5 RM-5 RS-3 RS-3 RT-4 RM-5 PD 984 | 5 HYDE PARK 5 SOUTH SHORE 5 WOODLAWN 5 WOODLAWN 5 GREATER GRAND CROSSING 5 GREATER GRAND CROSSING 5 SOUTH SHORE 5 WOODLAWN 5 SOUTH SHORE | Verified Verified Partially Verified Unverified Unverified Unverified Unverified Unverified Unverified Unverified | - - - - - | 9/25/1996 - 4/17/1985 - |
| 20-15-104-008-0000 20-23-413-014-0000 20-23-226-021-0000 20-23-220-018-0000 20-26-102-039-0000 20-23-414-003-0000 20-23-227-003-0000 20-23-227-003-0000 20-26-401-019-0000 20-26-401-019-0000 20-26-401-019-0000 | 5500 S UNIVERSITY AVE 1429 E 697H ST 1525 E 667H PL 1420 E MARQUETTE RD 7152 S ELLIS AVE 7154 S ELLIS AVE 1449 E 697H ST 1408 E 667H PL 1310 E 767H ST 1338 E 757H ST | Owned by City - | PD 43 RT-4 RM-5 RM-5 RS-3 RS-3 RT-4 RM-5 PD 984 B3-2 | 5 HYDE PARK 5 SOUTH SHORE 5 WOODLAWN 5 WOODLAWN 5 GREATER GRAND CROSSING 5 GREATER GRAND CROSSING 5 SOUTH SHORE 5 WOODLAWN 5 SOUTH SHORE 5 SOUTH SHORE | Verified Verified Partially Verified Unverified Unverified Unverified Unverified Unverified Unverified Unverified Unverified Unverified | - - - - - - | 9/25/1996 - 4/17/1985 - |
| 20-15-104-008-0000 20-23-413-014-0000 20-23-226-021-0000 20-23-220-018-0000 20-26-102-039-0000 20-26-102-040-0000 20-23-421-003-0000 20-23-227-003-0000 20-26-401-019-0000 20-26-402-008-0000 20-26-421-002-0000 | 5500 S UNIVERSITY AVE 1429 E 69TH ST 1525 E 66TH PL 1420 E MARQUETTE RD 7152 S ELLIS AVE 7154 S ELLIS AVE 1449 E 69TH ST 1408 E 66TH PL 1310 E 76TH ST 1333 E 75TH ST | Owned by City - | PD 43 RT-4 RM-5 RM-5 RS-3 RS-3 RT-4 RM-5 PD 984 B3-2 RS-3 | 5 HYDE PARK 5 SOUTH SHORE 5 WOODLAWN 5 WOODLAWN 5 GREATER GRAND CROSSING 5 GREATER GRAND CROSSING 5 SOUTH SHORE 5 WOODLAWN 5 SOUTH SHORE 5 SOUTH SHORE 5 SOUTH SHORE 5 SOUTH SHORE | Verified Verified Partially Verified Unverified | - - - - - - | 9/25/1996 - 4/17/1985 - |
| 20-15-104-008-0000 20-23-413-0114-0000 20-23-226-021-0000 20-23-220-018-0000 20-26-102-039-0000 20-23-414-003-0000 20-23-227-003-0000 20-26-401-019-0000 20-26-402-008-0000 20-26-402-008-0000 20-26-421-002-0000 20-26-221-0017-0000 | 5500 S UNIVERSITY AVE 1429 E 69TH ST 1525 E 66TH PL 1420 E MARQUETTE RD 7152 S ELLIS AVE 1543 E ELLIS AVE 1449 E 69TH ST 1408 E 66TH PL 1330 E 76TH ST 1353 E 75TH ST 1439 E 77TH ST 1431 E MARQUETTE RD | Owned by City - | PD 43 RT-4 RM-5 RM-5 RS-3 RS-3 RT-4 RM-5 PD 984 B3-2 RS-3 RM-5 | 5 HYDE PARK 5 SOUTH SHORE 5 WOODLAWN 5 WOODLAWN 5 GREATER GRAND CROSSING 5 SOUTH SHORE 5 WOODLAWN 5 SOUTH SHORE 5 WOODLAWN | Verified Verified Partially Verified Unverified | | 9/25/1996 - 4/17/1985 - |
| 20-15-104-008-0000 20-23-413-014-0000 20-23-226-021-0000 20-23-220-018-0000 20-26-102-039-0000 20-23-414-003-0000 20-23-227-003-0000 20-23-227-003-0000 20-26-401-019-0000 20-26-401-019-0000 20-26-401-019-0000 20-26-421-002-0000 20-23-217-016-0000 20-23-117-016-0000 | 5500 S UNIVERSITY AVE 1429 E 697H ST 1525 E 667H PL 1420 E MARQUETTE RD 7152 S ELLIS AVE 7154 S ELLIS AVE 1449 E 697H ST 1408 E 667H PL 1310 E 767H ST 1353 E 757H ST 1439 E 777H ST 1414 E MARQUETTE RD 6541 S GREENWOOD AVE | Owned by City | PD 43 RT-4 RM-5 RM-5 RS-3 RS-3 RT-4 RM-5 PD 984 B3-2 RS-3 RM-5 RT-4 | 5 HYDE PARK 5 SOUTH SHORE 5 WOODLAWN 5 WOODLAWN 5 GREATER GRAND CROSSING 5 GREATER GRAND CROSSING 5 SOUTH SHORE 5 WOODLAWN 5 SOUTH SHORE 5 SOUTH SHORE 5 WOODLAWN 5 WOODLAWN 5 WOODLAWN | Verified Verified Partially Verified Unverified | | 9/25/1996 - 4/17/1985 - |
| 20-15-104-008-0000 20-23-413-014-0000 20-23-226-021-0000 20-23-220-018-0000 20-26-102-039-0000 20-26-102-040-0000 20-23-414-003-0000 20-23-227-003-0000 20-26-401-019-0000 20-26-401-019-0000 20-26-421-002-0000 20-23-227-01 | 5500 S UNIVERSITY AVE 1429 E 697H ST 1525 E 667H PL 1420 E MARQUETTE RD 7152 S ELLIS AVE 7154 S ELLIS AVE 1449 E 697H ST 1408 E 667H PL 1310 E 767H ST 1439 E 777H ST 1414 E MARQUETTE RD 6541 S GREENWOOD AVE 1419 E 667H PL | Owned by City | PD 43 RT-4 RM-5 RM-5 RS-3 RS-3 RT-4 RM-5 PD 984 B3-2 RS-3 RM-5 RM-5 | 5 HYDE PARK 5 SOUTH SHORE 5 WOODLAWN 5 WOODLAWN 5 GREATER GRAND CROSSING 5 GREATER GRAND CROSSING 5 SOUTH SHORE 5 WOODLAWN 5 SOUTH SHORE 5 WOODLAWN 5 WOODLAWN 5 WOODLAWN 5 WOODLAWN | Verified Verified Partially Verified Unverified | | 9/25/1996 - 4/17/1985 - |
| 20-15-104-008-0000 20-23-413-0114-0000 20-23-226-021-0000 20-23-220-018-0000 20-26-102-039-0000 20-23-414-003-0000 20-23-227-003-0000 20-23-227-003-0000 20-26-401-019-0000 20-26-401-019-0000 20-26-421-002-0000 20-23-220-017-0000 20-23-220-017-0000 20-23-227-034-0000 20-23-227-034-0000 20-26-421-005-0000 | 5500 S UNIVERSITY AVE 1429 E 697TH ST 1525 E 667TH PL 1420 E MARQUETTE RD 7154 S ELLIS AVE 7154 S ELLIS AVE 1449 E 697TH ST 1408 E 667TH PL 1330 E 757TH ST 1439 E 77TH ST 1414 E MARQUETTE RD 6541 S GREENWOOD AVE 1419 E 667TH PL 7700 S BLACKSTONE AVE | Owned by City | PD 43 RT-4 RM-5 RM-5 RS-3 RS-3 RT-4 RM-5 PD 984 B3-2 RS-3 RM-5 RT-4 | 5 HYDE PARK 5 SOUTH SHORE 5 WOODLAWN 5 WOODLAWN 5 GREATER GRAND CROSSING 5 SOUTH SHORE 5 WOODLAWN 5 SOUTH SHORE 5 WOODLAWN 5 WOODLAWN 5 WOODLAWN 5 WOODLAWN 5 WOODLAWN 5 SOUTH SHORE | Verified Verified Partially Verified Unverified | | 9/25/1996 - 4/17/1985 - |
| 20-15-104-008-0000 20-23-413-014-0000 20-23-240-021-0000 20-23-220-018-0000 20-26-102-040-0000 20-23-414-003-0000 20-23-414-003-0000 20-23-414-003-0000 20-26-401-019-0000 20-26-401-019-0000 20-26-421-002-0000 20-23-227-034-0000 20-23-227-034-0000 20-26-421-105-0000 20-26-421-105-0000 | 5500 S UNIVERSITY AVE 1429 E 697H ST 1525 E 667H PL 1420 E MARQUETTE RD 7152 S ELLIS AVE 7154 S ELLIS AVE 1449 E 697H ST 1408 E 667H PL 1310 E 767H ST 1439 E 777H ST 1439 E 777H ST 14314 E MARQUETTE RD 6541 S GREENWOOD AVE 1419 E 667H PL 7700 S BLACKSTONE AVE 2212 E 71ST ST | Owned by City | PD 43 RT-4 RM-5 RM-5 RS-3 RS-3 RT-4 RM-5 PD 984 B3-2 RS-3 RM-5 RT-4 RM-5 RT-4 RM-5 | 5 HYDE PARK 5 SOUTH SHORE 5 WOODLAWN 5 WOODLAWN 5 GREATER GRAND CROSSING 5 GREATER GRAND CROSSING 5 SOUTH SHORE 5 WOODLAWN 5 SOUTH SHORE 5 SOUTH SHORE 5 WOODLAWN 5 WOODLAWN 5 WOODLAWN 5 WOODLAWN 5 WOODLAWN 5 SOUTH SHORE | Verified Verified Partially Verified Unverified | | 9/25/1996 - 4/17/1985 - |
| 20-15-104-008-0000 20-23-413-0114-0000 20-23-226-021-0000 20-23-220-018-0000 20-26-102-039-0000 20-23-414-003-0000 20-23-227-003-0000 20-23-227-003-0000 20-26-401-019-0000 20-26-401-019-0000 20-26-421-002-0000 20-23-220-017-0000 20-23-220-017-0000 20-23-227-034-0000 20-23-227-034-0000 20-26-421-005-0000 | 5500 S UNIVERSITY AVE 1429 E 697TH ST 1525 E 667TH PL 1420 E MARQUETTE RD 7154 S ELLIS AVE 7154 S ELLIS AVE 1449 E 697TH ST 1408 E 667TH PL 1330 E 757TH ST 1439 E 77TH ST 1414 E MARQUETTE RD 6541 S GREENWOOD AVE 1419 E 667TH PL 7700 S BLACKSTONE AVE | Owned by City - | PD 43 RT-4 RM-5 RM-5 RS-3 RS-3 RT-4 RM-5 PD 984 B3-2 RS-3 RM-5 RT-4 | 5 HYDE PARK 5 SOUTH SHORE 5 WOODLAWN 5 WOODLAWN 5 GREATER GRAND CROSSING 5 SOUTH SHORE 5 WOODLAWN 5 SOUTH SHORE 5 WOODLAWN 5 WOODLAWN 5 WOODLAWN 5 WOODLAWN 5 WOODLAWN 5 SOUTH SHORE | Verified Verified Partially Verified Unverified | | 9/25/1996 - 4/17/1985 - 6/6/1972 |
| 20-15-104-008-0000 20-23-413-014-0000 20-23-226-021-0000 20-23-220-018-0000 20-26-102-040-0000 20-26-102-040-0000 20-23-421-003-0000 20-26-401-019-0000 20-26-401-019-0000 20-26-421-002-0000 20-23-227-034-0000 20-23-227-034-0000 20-23-227-034-0000 20-23-227-034-0000 20-23-225-006-0000 | 5500 S UNIVERSITY AVE 1429 E 697H ST 1525 E 667H PL 1420 E MARQUETTE RD 7154 S ELLIS AVE 1449 E 697H ST 1408 E 667H PL 1310 E 767H ST 1439 E 777H ST 1439 E 777H ST 1414 E MARQUETTE RD 6541 S GREENWOOD AVE 1419 E 667H PL 7700 S BLACKSTONE AVE 2212 E 71ST ST 1425 E MARQUETTE RD | Owned by City - | PD 43 RT-4 RM-5 RM-5 RS-3 RS-3 RT-4 RM-5 PD 984 B3-2 RS-3 RM-5 RM-5 RS-3 RM-5 RS-3 | 5 HYDE PARK 5 SOUTH SHORE 5 WOODLAWN 5 WOODLAWN 5 GREATER GRAND CROSSING 5 GREATER GRAND CROSSING 5 SOUTH SHORE 5 WOODLAWN 5 SOUTH SHORE 5 SOUTH SHORE 5 WOODLAWN 5 WOODLAWN 5 WOODLAWN 5 WOODLAWN 5 SOUTH SHORE 5 SOUTH SHORE 5 WOODLAWN 5 WOODLAWN 5 SOUTH SHORE 5 SOUTH SHORE 5 SOUTH SHORE | Verified Verified Partially Verified Unverified | | 9/25/1996 - 4/17/1985 - |
| 20-15-104-008-0000 20-23-413-0114-0000 20-23-226-021-0000 20-23-220-018-0000 20-26-102-039-0000 20-26-102-039-0000 20-23-214-4003-0000 20-23-227-003-0000 20-26-401-019-0000 20-26-401-019-0000 20-26-421-002-0000 20-23-220-017-0000 20-23-220-017-0000 20-23-220-017-0000 20-23-220-017-0000 20-23-225-006-0000 20-23-225-006-0000 20-23-225-006-0000 20-23-225-006-0000 | 5500 S UNIVERSITY AVE 1429 E 697H ST 1525 E 667H PL 1420 E MARQUETTE RD 7152 S ELLIS AVE 7154 S ELLIS AVE 1449 E 697H ST 1408 E 667H PL 1310 E 767H ST 1353 E 757H ST 1439 E 757H ST 1431 E 767H ST 1431 E 767H ST 1431 E 667H PL 7700 S BLACKSTONE AVE 2212 E 715T ST 1425 E MARQUETTE RD 1425 E MARQUETTE RD | Owned by City | PD 43 RT-4 RM-5 RM-5 RM-5 RS-3 RT-4 RM-5 PD 984 B3-2 RS-3 RM-5 RT-4 RM-5 RT-4 RM-5 RT-4 | 5 HYDE PARK 5 SOUTH SHORE 5 WOODLAWN 5 WOODLAWN 5 GREATER GRAND CROSSING 5 SOUTH SHORE 5 WOODLAWN 5 SOUTH SHORE 5 WOODLAWN 5 WOODLAWN 5 WOODLAWN 5 WOODLAWN 5 SOUTH SHORE 5 WOODLAWN 5 SOUTH SHORE 5 WOODLAWN 5 SOUTH SHORE 5 WOODLAWN 5 SOUTH SHORE | Verified Verified Partially Verified Unverified Partially Verified | | 9/25/1996 - 4/17/1985 - 6/6/1972 |
| 20-15-104-008-0000 20-23-413-0114-0000 20-23-226-021-0000 20-23-220-018-0000 20-26-102-039-0000 20-26-102-039-0000 20-23-214-4003-0000 20-23-227-003-0000 20-26-402-008-0000 20-26-402-008-0000 20-26-421-002-0000 20-23-220-017-0000 20-23-220-017-0000 20-23-220-017-0000 20-23-225-006-0000 20-23-225-006-0000 20-23-215-010-0000 20-23-412-018-0000 20-23-412-018-0000 20-23-412-018-0000 20-23-412-018-0000 20-23-412-018-0000 | 5500 S UNIVERSITY AVE 1429 E 697H ST 1525 E 667H PL 1420 E MARQUETTE RD 7152 S ELLIS AVE 7154 S ELLIS AVE 1449 E 697H ST 1408 E 697H ST 1408 E 667H PL 1310 E 767H ST 1338 E 757H ST 1439 E 77TH ST 1439 E 77TH ST 1431 E MARQUETTE RD 6541 S GREENWOOD AVE 1419 E 667H PL 7700 S BLACKSTONE AVE 2212 E 71ST ST 1425 E MARQUETTE RD 1916 E 73RD ST 6939 S DORCHESTER AVE 6933 S DORCHESTER AVE 710S S WOODLAWN AVE | Owned by City | PD 43 RT-4 RM-5 RM-5 RM-5 RS-3 RT-4 RM-5 PD 984 B3-2 RS-3 RM-5 RT-4 RM-5 RT-4 RM-5 RS-3 RT-4 RM-5 RS-3 RT-4 RT-4 RT-4 RT-4 RT-4 RT-4 RT-4 RT-4 | 5 HYDE PARK 5 SOUTH SHORE 5 WOODLAWN 5 WOODLAWN 5 GREATER GRAND CROSSING 5 SOUTH SHORE 5 WOODLAWN 5 SOUTH SHORE 5 SOUTH SHORE 5 SOUTH SHORE 5 SOUTH SHORE 5 WOODLAWN 5 WOODLAWN 5 WOODLAWN 5 WOODLAWN 5 WOODLAWN 5 SOUTH SHORE | Verified Verified Partially Verified Unverified | | 9/25/1996 - 4/17/1985 - 6/6/1972 |
| 20-15-104-008-0000 20-23-413-014-0000 20-23-426-021-0000 20-23-220-018-0000 20-26-102-040-0000 20-23-414-003-0000 20-23-414-003-0000 20-23-414-003-0000 20-26-401-019-0000 20-26-401-019-0000 20-26-401-0000 20-23-227-003-0000 20-23-227-034-0000 20-23-227-034-0000 20-23-225-006-0000 20-23-225-006-0000 20-23-412-018-0000 20-23-412-018-0000 20-23-412-018-0000 20-23-412-018-0000 20-23-412-018-0000 20-23-412-018-0000 20-23-220-033-0000 | 5500 S UNIVERSITY AVE 1429 E 697TH ST 1525 E 667TH PL 1420 E MARQUETTE RD 7152 S ELLIS AVE 7154 S ELLIS AVE 1449 E 697TH ST 1408 E 667TH PL 1310 E 767TH ST 1439 E 777TH ST 1439 E 777TH ST 1431 E MARQUETTE RD 6541 S GREENWOOD AVE 1419 E 667TH PL 7700 S BLACKSTONE AVE 2212 E 71ST ST 1425 E MARQUETTE RD 6933 S DORCHESTER AVE 6933 S DORCHESTER AVE 6933 S DORCHESTER AVE 1055 S WOODLAWN AVE 1450 E MARQUETTE RD | Owned by City | PD 43 RT-4 RM-5 RM-5 RS-3 RS-3 RT-4 RM-5 PD 984 B3-2 RS-3 RM-5 RT-4 RM-5 RS-3 RM-5 RT-4 RM-7 RM-7 RM-7 RM-7 RM-7 RM-7 RM-7 RM-7 | 5 HYDE PARK 5 SOUTH SHORE 5 WOODLAWN 5 WOODLAWN 5 GREATER GRAND CROSSING 5 GREATER GRAND CROSSING 5 SOUTH SHORE 5 WOODLAWN 5 SOUTH SHORE 5 SOUTH SHORE 5 WOODLAWN 5 WOODLAWN 5 WOODLAWN 5 WOODLAWN 5 SOUTH SHORE 5 GREATER GRAND CROSSING 5 WOODLAWN | Verified Verified Partially Verified Unverified | | 9/25/1996 - 4/17/1985 - 6/6/1972 |
| 20-15-104-008-0000 20-23-413-0114-0000 20-23-126-021-0000 20-23-226-021-0000 20-26-102-039-0000 20-26-102-039-0000 20-23-414-003-0000 20-23-227-003-0000 20-26-401-019-0000 20-26-401-019-0000 20-26-401-019-0000 20-23-210-0000 20-23-117-016-0000 20-23-217-034-0000 20-23-217-034-0000 20-23-217-016-0000 20-23-117-016-0000 20-23-117-016-0000 20-23-117-016-0000 20-23-117-016-0000 20-23-117-016-0000 20-23-117-016-0000 20-23-117-016-0000 20-23-117-016-0000 20-23-117-016-0000 20-23-117-016-0000 20-23-117-016-0000 20-23-117-016-0000 20-23-117-016-0000 20-23-117-016-0000 20-23-117-016-0000 20-23-117-016-0000 20-23-117-016-0000 20-23-117-016-0000 20-23-117-016-0000 | 5500 S UNIVERSITY AVE 1429 E 69TH ST 1525 E 66TH PL 1420 E MARQUETTE RD 7152 S ELUS AVE 7154 S ELUS AVE 1449 E 69TH ST 1408 E 66TH PL 1310 E 76TH ST 1353 E 75TH ST 1414 E MARQUETTE RD 6541 S GREENWOOD AVE 1419 E 66TH PL 7700 S BLACKSTONE AVE 2212 E 71ST ST 1415 E 71ST ST 1416 E 73RD ST 6939 S DORCHESTER AVE 7105 S WOODLAWH AVE 1450 E MARQUETTE RD | Owned by City | PD 43 RT-4 RM-5 RM-5 RM-5 RS-3 RT-4 RM-5 PD 984 B3-2 RS-3 RM-5 RT-4 RM-5 RS-3 B1-3 RM-5 RT-4 RT-4 RT-4 RT-4 RS-3 RM-5 RT-4 | 5 HYDE PARK 5 SOUTH SHORE 5 WOODLAWN 5 WOODLAWN 5 GREATER GRAND CROSSING 5 SOUTH SHORE 5 WOODLAWN 5 SOUTH SHORE 5 SOUTH SHORE 5 SOUTH SHORE 5 WOODLAWN 5 WOODLAWN 5 WOODLAWN 5 SOUTH SHORE 5 SOUTH SHO | Verified Verified Verified Dartially Verified Unverified Verified Partially Verified Verified Partially Verified Partially Verified | | 9/25/1996 - 4/17/1985 - 6/6/1972 |
| 20-15-104-008-0000 20-23-413-0114-0000 20-23-426-021-0000 20-23-220-018-0000 20-26-102-039-0000 20-26-102-039-0000 20-23-414-003-0000 20-23-227-003-0000 20-26-402-008-0000 20-26-402-008-0000 20-26-402-008-0000 20-23-220-017-0000 20-23-220-017-0000 20-23-220-017-0000 20-23-221-010-0000 20-23-221-010-0000 20-23-221-010-0000 20-23-412-018-0000 20-23-412-018-0000 20-23-23-116-013-0000 20-23-116-013-0000 20-23-116-013-0000 20-23-116-013-0000 20-23-116-013-0000 | 5500 S UNIVERSITY AVE 1429 E 697TH ST 1525 E 667TH PL 1420 E MARQUETTE RD 7152 S ELLIS AVE 7154 S ELLIS AVE 1449 E 697TH ST 1408 E 667TH PL 1310 E 767TH ST 1338 E 757TH ST 1439 E 77TH ST 1439 E 77TH ST 1439 E 77TH ST 1439 E 667TH PL 7700 S BLACKSTONE AVE 2212 E 71ST ST 1425 E MARQUETTE RD 1916 E 73RD ST 1939 S DORCHESTER AVE 1933 S DORCHESTER AVE 7105 S WOODLAWN AVE 1450 E MARQUETTE RD 1504 S GREENWOOD AVE | Owned by City | PD 43 RT-4 RM-5 RM-5 RM-5 RS-3 RT-4 RM-5 PD 984 B3-2 RS-3 RM-5 RT-4 RM-5 RT-4 RM-5 RS-3 B1-3 RM-5 RT-4 RT-4 RT-4 RT-4 RT-4 RT-4 RT-4 RT-4 | 5 HYDE PARK 5 SOUTH SHORE 5 WOODLAWN 5 WOODLAWN 5 GREATER GRAND CROSSING 5 SOUTH SHORE 5 WOODLAWN 5 SOUTH SHORE 5 SOUTH SHORE 5 SOUTH SHORE 5 SOUTH SHORE 5 WOODLAWN 5 WOODLAWN 5 WOODLAWN 5 WOODLAWN 5 WOODLAWN 5 SOUTH SHORE 5 WOODLAWN 5 WOODLAWN 5 WOODLAWN | Verified Verified Partially Verified Unverified Partially Verified Partially Verified Partially Verified Partially Verified Partially Verified Partially Verified | | 9/25/1996 - 4/17/1985 - 6/6/1972 |
| 20-15-104-008-0000 20-23-413-014-0000 20-23-240-021-0000 20-23-220-018-0000 20-26-102-039-0000 20-26-102-040-0000 20-23-414-003-0000 20-23-414-003-0000 20-26-401-019-0000 20-26-401-019-0000 20-26-401-0000 20-23-117-016-0000 20-23-127-034-0000 20-23-227-034-0000 20-23-225-006-0000 20-23-225-006-0000 20-23-412-018-0000 20-23-412-018-0000 20-23-412-018-0000 20-23-411-018-0000 20-23-411-018-0000 20-23-211-018-0000 20-23-211-018-0000 20-23-211-018-0000 20-23-211-018-0000 20-23-211-018-0000 20-23-211-018-0000 20-23-116-013-0000 20-23-112-006-0000 20-23-112-006-0000 20-23-122-006-0000 20-23-122-006-0000 | 5500 S UNIVERSITY AVE 1429 E 697TH ST 1525 E 667TH PL 1420 E MARQUETTE RD 7152 S ELLIS AVE 7154 S ELLIS AVE 1449 E 697TH ST 1408 E 667TH PL 1310 E 767TH ST 1439 E 777TH ST 1439 E 777TH ST 1439 E 777TH ST 1431 E MARQUETTE RD 6541 S GREENWOOD AVE 1419 E 667TH PL 7700 S BLACKSTONE AVE 2212 E 71ST ST 1425 E MARQUETTE RD 1936 E 73RD ST 6939 S DORCHESTER AVE 6933 S DORCHESTER AVE 1933 S DORCHESTER AVE 1450 E MARQUETTE RD 1550 S WOODLAWN AVE 1450 E MARQUETTE RD 15648 S DREXEL AVE | Owned by City | PD 43 RT-4 RM-5 RM-5 RS-3 RS-3 RT-4 RM-5 PD 984 B3-2 RS-3 RM-5 RT-4 RM-5 RS-3 RM-5 RT-4 RM-5 RS-3 RM-5 RT-4 RM-5 RT-4 RT-4 RT-4 RT-4 RT-4 RT-4 RT-4 RT-4 | 5 HYDE PARK 5 SOUTH SHORE 5 WOODLAWN 5 WOODLAWN 5 GREATER GRAND CROSSING 5 GREATER GRAND CROSSING 5 SOUTH SHORE 5 WOODLAWN 5 SOUTH SHORE 5 SOUTH SHORE 5 WOODLAWN 5 WOODLAWN 5 WOODLAWN 5 SOUTH SHORE 5 SOUTH SHORE 5 SOUTH SHORE 5 WOODLAWN 5 SOUTH SHORE 5 WOODLAWN 5 WOODLAWN 5 WOODLAWN 5 WOODLAWN 5 WOODLAWN 5 WOODLAWN | Verified Verified Partially Verified Unverified Partially Verified Partially Verified Partially Verified Verified Unverified Unverified Unverified Unverified Unverified Unverified Unverified Unverified Partially Verified | | 9/25/1996 - 4/17/1985 - 6/6/1972 |
| 20-15-104-008-0000 20-23-413-0114-0000 20-23-1226-021-0000 20-23-226-021-0000 20-26-102-039-0000 20-26-102-039-0000 20-23-414-003-0000 20-23-414-003-0000 20-23-227-003-0000 20-26-401-019-0000 20-26-401-019-0000 20-23-21-002-0000 20-23-117-016-0000 20-23-117-016-0000 20-23-217-034-0000 20-23-217-034-0000 20-23-217-034-0000 20-23-117-016-0000 20-23-117-016-0000 20-23-117-016-0000 20-23-117-016-0000 20-23-117-016-0000 20-23-117-016-0000 20-23-117-016-0000 20-23-117-016-0000 20-23-117-016-0000 20-23-117-016-0000 20-23-117-016-0000 20-23-116-013-0000 20-23-116-013-0000 20-23-122-006-0000 20-23-122-006-0000 20-23-220-0214-0000 20-23-220-014-0000 20-23-220-014-0000 | 5500 S UNIVERSITY AVE 1429 E 69TH ST 1525 E 66TH PL 1420 E MARQUETTE RD 7152 S ELUS AVE 1449 E 69TH ST 1449 E 69TH ST 1449 E 69TH ST 1430 E 75TH ST 1353 E 75TH ST 1431 E MARQUETTE RD 6541 S GREENWOOD AVE 1449 E 69TH PL 7700 S BLACKSTONE AVE 2212 E 71ST ST 1412 E MARQUETTE RD 1916 E 73RD ST 6939 S DORCHESTER AVE 7105 S WOODLAWN AVE 1450 E MARQUETTE RD 6648 S ORCHESTER RVE 7105 S WOODLAWN AVE 1450 E MARQUETTE RD 1440 E MARQUETTE RD 1440 E MARQUETTE RD 1440 E MARQUETTE RD 1440 E MARQUETTE RD | Owned by City | PD 43 RT-4 RM-5 RM-5 RS-3 RT-4 RM-5 PD 984 B3-2 RS-3 RT-4 RM-5 RT-4 RM-5 RS-3 B1-3 RM-5 RT-4 RT-4 RT-4 RT-4 RS-3 RM-5 RT-4 RT-4 RS-3 RM-5 RT-4 RT-4 RT-4 RS-3 RM-5 RT-4 RT-4 RT-4 RT-4 RT-4 RM-5 RT-4 RT-5 RT-4 RT-5 RT-4 RT-5 RT-5 RT-6 | 5 HYDE PARK 5 SOUTH SHORE 5 WOODLAWN 5 WOODLAWN 5 GREATER GRAND CROSSING 5 SOUTH SHORE 5 WOODLAWN 5 SOUTH SHORE 5 SOUTH SHORE 5 SOUTH SHORE 5 WOODLAWN 5 WOODLAWN 5 WOODLAWN 5 SOUTH SHORE 5 WOODLAWN | Verified Verified Verified Partially Verified Unverified Verified Unverified Verified Verified Verified Verified Unverified Verified Verified Verified Verified Verified | | 9/25/1996 - 4/17/1985 - 6/6/1972 |
| 20-15-104-008-0000 20-23-413-014-0000 20-23-413-014-0000 20-23-220-018-0000 20-26-102-039-0000 20-26-102-039-0000 20-23-227-003-0000 20-23-217-003-0000 20-23-217-003-0000 20-26-402-008-0000 20-26-402-008-0000 20-26-402-008-0000 20-23-217-016-0000 20-23-220-017-0000 20-23-227-034-0000 20-23-225-006-0000 20-23-213-010-0000 20-23-412-018-0000 20-23-412-018-0000 20-23-412-018-0000 20-23-116-013-0000 20-23-122-006-0000 20-23-122-006-0000 20-23-122-006-0000 20-23-122-006-0000 20-23-122-008-0000 20-23-122-008-0000 20-23-122-008-0000 20-23-122-008-0000 20-23-220-014-0000 20-23-220-014-0000 20-23-220-014-0000 20-23-220-014-0000 20-23-220-014-0000 20-23-220-014-0000 | 5500 S UNIVERSITY AVE 1429 E 697TH ST 1525 E 667TH PL 1420 E MARQUETTE RD 7152 S ELLIS AVE 7154 S ELLIS AVE 1449 E 697TH ST 1430 E 697TH ST 1430 E 757TH ST 1430 E 77TH ST 1439 E 667TH PL 7700 S BLACKSTONE AVE 2212 E 71ST ST 1425 E MARQUETTE RD 1916 E 73RD ST 1939 S DORCHESTER AVE 1933 S DORCHESTER AVE 1450 E MARQUETTE RD 1440 E MARQUETTE RD 1440 E MARQUETTE RD 1442 E MARQUETTE RD 1442 E MARQUETTE RD 1442 E MARQUETTE RD | Owned by City | PD 43 RT-4 RM-5 RM-5 RM-5 RS-3 RT-4 RM-5 PD 984 B3-2 RS-3 RM-5 RT-4 RM-5 RT-4 RM-5 RT-4 RT-4 RT-4 RT-4 RT-4 RT-4 RT-4 RT-4 | 5 HYDE PARK 5 SOUTH SHORE 5 WOODLAWN 5 WOODLAWN 5 GREATER GRAND CROSSING 5 GREATER GRAND CROSSING 5 SOUTH SHORE 5 WOODLAWN 5 SOUTH SHORE 5 SOUTH SHORE 5 WOODLAWN 5 WOODLAWN 5 WOODLAWN 5 WOODLAWN 5 WOODLAWN 5 SOUTH SHORE 5 WOODLAWN | Verified Verified Verified Partially Verified Unverified Partially Verified Unverified | | 9/25/1996 - 4/17/1985 - 6/6/1972 |
| 20-15-104-008-0000 20-23-413-014-0000 20-23-426-021-0000 20-23-220-018-0000 20-26-102-039-0000 20-26-102-040-0000 20-23-414-003-0000 20-23-414-003-0000 20-26-401-019-0000 20-26-401-019-0000 20-26-401-0000 20-23-227-003-0000 20-23-227-034-0000 20-23-227-034-0000 20-23-225-006-0000 20-23-225-006-0000 20-23-412-018-0000 20-23-412-018-0000 20-23-412-018-0000 20-23-316-013-0000 20-23-316-013-0000 20-23-312-010-0000 20-23-312-010-0000 20-23-322-00000 20-23-322-00000 20-23-322-00000 20-23-322-00000 20-23-322-00000 20-23-322-0014-0000 20-23-322-014-0000 20-23-322-014-0000 20-23-320-024-0000 20-23-301-010-0000 | 5500 S UNIVERSITY AVE 1429 E 697TH ST 1525 E 667TH PL 1420 E MARQUETTE RD 7152 S ELLIS AVE 7154 S ELLIS AVE 1449 E 697TH ST 1408 E 667TH PL 1310 E 767TH ST 1439 E 77TH ST 1439 E 77TH ST 1431 E 75TH ST 1431 E 75TH ST 1431 E MARQUETTE RD 6541 S GREENWOOD AVE 1419 E 667TH PL 7700 S BLACKSTONE AVE 2212 E 71ST ST 1425 E MARQUETTE RD 1916 E 73RD ST 6939 S DORCHESTER AVE 6933 S DORCHESTER AVE 1935 S WOODDLAWN AVE 1450 E MARQUETTE RD 1505 E WOODDLAWN AVE 1450 E MARQUETTE RD 1506 AS OREKEL AVE 1440 E MARQUETTE RD 1442 E MARQUETTE RD 1443 E 667TH PL 16736 S DORCHESTER AVE | Owned by City | PD 43 RT-4 RM-5 RM-5 RS-3 RS-3 RT-4 RM-5 PD 984 B3-2 RS-3 RM-5 RT-4 RM-5 RS-3 RM-5 RT-4 RM-5 RS-3 RM-5 RT-4 RT-4 RT-4 RT-4 RT-4 RT-4 RT-4 RT-4 | 5 HYDE PARK 5 SOUTH SHORE 5 WOODLAWN 5 WOODLAWN 5 GREATER GRAND CROSSING 5 GREATER GRAND CROSSING 5 SOUTH SHORE 5 WOODLAWN 5 SOUTH SHORE 5 SOUTH SHORE 5 WOODLAWN 5 WOODLAWN 5 WOODLAWN 5 WOODLAWN 5 SOUTH SHORE 6 SOUTH SHORE 5 SOUTH SHORE 6 SOUTH SHORE 5 SOUTH SHORE 6 SOUTH SHORE 5 WOODLAWN 5 SOUTH SHORE | Verified Verified Partially Verified Unverified Verified Partially Verified Verified Unverified Unverified Unverified Unverified Unverified Unverified | | 9/25/1996 - 4/17/1985 - 6/6/1972 |
| 20-15-104-008-0000 20-23-413-0114-0000 20-23-1226-021-0000 20-23-220-0118-0000 20-26-102-039-0000 20-26-102-039-0000 20-23-214-4003-0000 20-23-217-003-0000 20-23-217-003-0000 20-26-401-019-0000 20-26-401-019-0000 20-23-210-017-0000 20-23-217-016-0000 20-23-217-016-0000 20-23-217-016-0000 20-23-217-016-0000 20-23-217-016-0000 20-23-217-016-0000 20-23-217-016-0000 20-23-117-016-0000 20-23-117-016-0000 20-23-117-016-0000 20-23-117-016-0000 20-23-117-016-0000 20-23-117-016-0000 20-23-117-016-0000 20-23-117-016-0000 20-23-122-006-0000 20-23-122-006-0000 20-23-220-014-0000 20-23-220-014-0000 20-23-220-014-0000 20-23-220-014-0000 20-23-220-014-0000 20-23-210-010-0000 20-23-2410-1010-0000 20-23-411-010-0000 20-23-411-010-0000 20-23-411-010-0000 20-23-241-010-0000 | 5500 S UNIVERSITY AVE 1429 E 69TH ST 1525 E 66TH PL 1420 E MARQUETTE RD 7152 S ELLIS AVE 1449 E 69TH ST 1408 E 66TH PL 1410 E 69TH ST 1408 E 66TH PL 1310 E 76TH ST 1353 E 75TH ST 1414 E MARQUETTE RD 6541 S GREENWOOD AVE 149 E 66TH PL 7700 S BLACKSTONE AVE 2212 E 71ST ST 1412 E MARQUETTE RD 1916 E 73RD ST 6939 S DORCHESTER AVE 6933 S DORCHESTER AVE 7105 S WOODLAWN AVE 1450 E MARQUETTE RD 1440 E MARQUETTE RD 1440 E MARQUETTE RD 1440 E MARQUETTE RD 1441 E MARQUETTE RD 1442 E MARQUETTE RD 1442 E MARQUETTE RD 1440 E MARQUETTE RD 1463 E 66TH PL 14736 S DORCHESTER AVE 14636 S DREXEL AVE 14636 S DREXEL AVE | Owned by City | PD 43 RT-4 RM-5 RM-5 RS-3 RT-4 RM-5 PD 984 B3-2 RS-3 RM-5 RT-4 RM-5 RS-3 B1-3 RM-5 RT-4 RT-4 RT-4 RT-4 RS-3 RM-5 RT-4 RT-4 RT-4 RT-4 RS-3 RM-5 RT-4 RT-4 RT-4 RS-3 RM-5 RT-4 RT-4 RT-4 RT-4 RS-3 RM-5 RT-4 RT-4 RT-4 RT-5 RM-5 RM-5 RM-5 | 5 HYDE PARK 5 SOUTH SHORE 5 WOODLAWN 5 WOODLAWN 5 GREATER GRAND CROSSING 5 SOUTH SHORE 5 WOODLAWN 5 SOUTH SHORE 5 SOUTH SHORE 5 SOUTH SHORE 5 WOODLAWN 5 WOODLAWN 5 WOODLAWN 5 SOUTH SHORE 5 WOODLAWN 5 SOUTH SHORE | Verified Verified Verified Partially Verified Unverified Verified Unverified | | 9/25/1996 - 4/17/1985 - 6/6/1972 |
| 20-15-104-008-0000 20-23-413-014-0000 20-23-426-021-0000 20-23-220-018-0000 20-26-102-039-0000 20-26-102-040-0000 20-23-414-003-0000 20-23-414-003-0000 20-26-401-019-0000 20-26-401-019-0000 20-26-401-0000 20-23-227-003-0000 20-23-227-034-0000 20-23-227-034-0000 20-23-225-006-0000 20-23-225-006-0000 20-23-412-018-0000 20-23-412-018-0000 20-23-412-018-0000 20-23-316-013-0000 20-23-316-013-0000 20-23-312-010-0000 20-23-312-010-0000 20-23-322-00000 20-23-322-00000 20-23-322-00000 20-23-322-00000 20-23-322-00000 20-23-322-0014-0000 20-23-322-014-0000 20-23-322-014-0000 20-23-320-024-0000 20-23-301-010-0000 | 5500 S UNIVERSITY AVE 1429 E 697TH ST 1525 E 667TH PL 1420 E MARQUETTE RD 7152 S ELLIS AVE 7154 S ELLIS AVE 1449 E 697TH ST 1408 E 667TH PL 1310 E 767TH ST 1353 E 757TH ST 1439 E 77TH ST 1439 E 77TH ST 1439 E 77TH ST 1439 E 77TH ST 1439 E 667TH PL 7700 S BLACKSTONE AVE 2212 E 71ST ST 1425 E MARQUETTE RD 1916 E 73RD ST 1939 S DORCHESTER AVE 1933 S DORCHESTER AVE 1450 E MARQUETTE RD 1450 S WOODLAWN AVE 1450 E MARQUETTE RD 1404 E MARQUETTE RD 1403 E 667TH PL 6736 S DORCHESTER AVE 1400 E MARQUETTE RD 1403 E 667TH PL 6736 S DORCHESTER AVE 1405 S WOODLAWN AVE 1450 E MARQUETTE RD 1403 E 667TH PL 6736 S DORCHESTER AVE 1408 E 71ST ST 2200 E 71ST ST | Owned by City | PD 43 RT-4 RM-5 RM-5 RS-3 RT-4 RM-5 PD 984 B3-2 RS-3 RM-5 RT-4 RM-5 RT-4 RM-5 RT-4 RT-4 RT-4 RT-4 RT-4 RT-4 RT-4 RT-5 RT-4 RT-4 RT-5 RT-4 RT-4 RT-4 RT-4 RT-4 RT-5 RT-4 RT-4 RT-4 RT-5 RT-4 RT-5 RT-4 RT-4 RT-4 RT-5 RT-4 RT-5 RT-4 RT-5 RT-5 RT-4 RT-5 RT-1 | 5 HYDE PARK 5 SOUTH SHORE 5 WOODLAWN 5 WOODLAWN 5 GREATER GRAND CROSSING 5 GREATER GRAND CROSSING 5 SOUTH SHORE 5 WOODLAWN 5 WOODLAWN 5 WOODLAWN 5 WOODLAWN 5 WOODLAWN 5 WOODLAWN 5 SOUTH SHORE 5 WOODLAWN 5 SOUTH SHORE 5 SOUTH SHORE 5 SOUTH SHORE | Verified Verified Verified Partially Verified Unverified | | 9/25/1996 - 4/17/1985 - 6/6/1972 |
| 20-15-104-008-0000 20-23-413-014-0000 20-23-420-01-0000 20-23-220-018-0000 20-26-102-039-0000 20-26-102-039-0000 20-23-214-003-0000 20-23-217-003-0000 20-23-217-003-0000 20-26-402-008-0000 20-26-402-008-0000 20-26-402-008-0000 20-23-217-016-0000 20-23-227-034-0000 20-23-227-034-0000 20-23-225-006-0000 20-23-215-010-0000 20-23-412-018-0000 20-23-412-018-0000 20-23-116-013-0000 20-23-120-010-0000 20-23-120-010-0000 20-23-120-010-0000 20-23-120-010-0000 20-23-120-010-0000 20-23-120-010-0000 20-23-120-010-0000 20-23-120-010-0000 20-23-220-014-0000 20-23-220-024-0000 20-23-220-014-0000 20-23-220-024-0000 20-23-220-024-0000 20-23-220-024-0000 20-23-220-024-0000 20-23-220-024-0000 20-23-220-024-0000 20-23-220-024-0000 20-23-221-0000 20-23-221-0000 20-23-221-00000 20-23-221-0000 20-23-221-0000 20-23-221-0000 | 5500 S UNIVERSITY AVE 1429 E 69TH ST 1525 E 66TH PL 1420 E MARQUETTE RD 7152 S ELLIS AVE 1449 E 69TH ST 1408 E 66TH PL 1410 E 69TH ST 1408 E 66TH PL 1310 E 76TH ST 1353 E 75TH ST 1414 E MARQUETTE RD 6541 S GREENWOOD AVE 149 E 66TH PL 7700 S BLACKSTONE AVE 2212 E 71ST ST 1412 E MARQUETTE RD 1916 E 73RD ST 6939 S DORCHESTER AVE 6933 S DORCHESTER AVE 7105 S WOODLAWN AVE 1450 E MARQUETTE RD 1440 E MARQUETTE RD 1440 E MARQUETTE RD 1440 E MARQUETTE RD 1441 E MARQUETTE RD 1442 E MARQUETTE RD 1442 E MARQUETTE RD 1440 E MARQUETTE RD 1463 E 66TH PL 14736 S DORCHESTER AVE 14636 S DREXEL AVE 14636 S DREXEL AVE | Owned by City | PD 43 RT-4 RM-5 RM-5 RS-3 RT-4 RM-5 PD 984 B3-2 RS-3 RM-5 RT-4 RM-5 RS-3 B1-3 RM-5 RT-4 RT-4 RT-4 RT-4 RS-3 RM-5 RT-4 RT-4 RT-4 RT-4 RS-3 RM-5 RT-4 RT-4 RT-4 RS-3 RM-5 RT-4 RT-4 RT-4 RT-4 RS-3 RM-5 RT-4 RT-4 RT-4 RT-5 RM-5 RM-5 RM-5 | 5 HYDE PARK 5 SOUTH SHORE 5 WOODLAWN 5 WOODLAWN 5 GREATER GRAND CROSSING 5 SOUTH SHORE 5 WOODLAWN 5 SOUTH SHORE 5 SOUTH SHORE 5 SOUTH SHORE 5 WOODLAWN 5 WOODLAWN 5 WOODLAWN 5 SOUTH SHORE 5 WOODLAWN 5 SOUTH SHORE | Verified Verified Verified Partially Verified Unverified Verified Unverified | | 9/25/1996 - 4/17/1985 - 6/6/1972 |
| 20-15-104-008-0000 20-23-413-014-0000 20-23-413-014-0000 20-23-220-018-0000 20-26-102-039-0000 20-26-102-040-0000 20-23-414-003-0000 20-23-414-003-0000 20-26-401-019-0000 20-26-401-019-0000 20-26-401-009-0000 20-23-117-016-0000 20-23-227-034-0000 20-23-227-034-0000 20-23-227-034-0000 20-23-225-006-0000 20-23-412-050-0000 20-23-412-050-0000 20-23-412-050-0000 20-23-412-050-0000 20-23-412-050-0000 20-23-412-050-0000 20-23-412-050-0000 20-23-412-050-0000 20-23-412-050-0000 20-23-20-050-0000 20-23-20-050-0000 20-23-20-050-0000 20-23-20-050-0000 20-23-20-050-0000 20-23-20-050-0000 20-23-20-050-0000 20-23-20-050-0000 20-23-20-050-0000 20-23-20-050-0000 20-23-20-050-0000 20-23-20-050-0000 20-23-20-050-0000 20-23-20-050-0000 20-23-401-010-0000 20-23-401-010-0000 20-23-401-010-0000 20-23-401-010-0000 20-23-401-010-0000 20-23-401-010-0000 | 5500 S UNIVERSITY AVE 1429 E 69TH ST 1525 E 66TH PL 1420 E MARQUETTE RD 7152 S ELLIS AVE 7154 S ELLIS AVE 1449 E 69TH ST 1408 E 66TH PL 1310 E 76TH ST 1353 E 75TH ST 1414 E MARQUETTE RD 6541 S GREENWOOD AVE 1419 E 66TH PL 7700 S BLACKSTONE AVE 2212 E 71ST ST 1916 E 73RD ST 6939 S DORCHESTER AVE 6933 S DORCHESTER AVE 7105 S WOODLAWN AVE 1450 E MARQUETTE RD 6540 S GREENWOOD AVE 6648 S DREXEL AVE 1404 E MARQUETTE RD 1412 E MARQUETTE RD 1402 E MARQUETTE RD 1404 E MARQUETTE RD 1405 E MARQUETTE RD 1406 E ARQUETTE RD 1407 E MARQUETTE RD 1407 E MARQUETTE RD 1408 E MARQUETTE RD 1409 E MARQUETTE RD 1409 E MARQUETTE RD 1401 E MARQUETTE RD 1401 E MARQUETTE RD 1402 E MARQUETTE RD 1403 E 66TH PL 6736 S DORCHESTER AVE 1708 E 71ST ST 1200 E 71ST ST 16738 S DORCHESTER AVE | Owned by City | PD 43 RT-4 RM-5 RM-5 RS-3 RS-3 RT-4 RM-5 PD 984 B3-2 RS-3 RM-5 RT-4 RM-5 RS-3 RM-5 RT-4 RM-5 RS-3 RM-5 RT-4 RM-5 RT-4 RT-4 RT-4 RT-4 RT-4 RT-4 RT-4 RT-4 | 5 HYDE PARK 5 SOUTH SHORE 5 WOODLAWN 5 WOODLAWN 5 GREATER GRAND CROSSING 5 GREATER GRAND CROSSING 5 SOUTH SHORE 5 WOODLAWN 5 SOUTH SHORE 5 SOUTH SHORE 5 WOODLAWN 5 WOODLAWN 5 WOODLAWN 5 SOUTH SHORE 5 WOODLAWN 5 SOUTH SHORE 5 SOUTH SHORE 5 SOUTH SHORE 5 SOUTH SHORE | Verified Verified Verified Partially Verified Unverified | | 9/25/1996 - 4/17/1985 - 6/6/1972 |
| 20-15-104-008-0000 20-23-413-0114-0000 20-23-1226-021-0000 20-23-220-0118-0000 20-26-102-039-0000 20-26-102-039-0000 20-23-414-003-0000 20-23-414-003-0000 20-23-414-003-0000 20-26-401-019-0000 20-26-401-019-0000 20-23-117-016-0000 20-23-117-016-0000 20-23-117-016-0000 20-23-127-034-0000 20-23-127-034-0000 20-23-121-0000 20-23-121-0000 20-23-121-0000 20-23-121-0000 20-23-121-00000 20-23-122-006-0000 20-23-122-006-0000 20-23-122-006-0000 20-23-122-006-0000 20-23-122-006-0000 20-23-122-006-0000 20-23-122-006-0000 20-23-122-006-0000 20-23-122-006-0000 20-23-122-006-0000 20-23-122-006-0000 20-23-122-006-0000 20-23-121-0000 20-23-121-0000 20-23-121-0000 20-23-121-0000 20-23-121-0000 20-23-121-0000 20-23-121-0000 20-23-121-0000 20-23-121-0000 20-23-121-0000 20-23-121-0000 20-23-121-0000 20-23-121-0000 20-23-121-0000 20-23-121-0000 20-23-121-0000 20-23-121-0000 20-23-121-0000 20-23-121-0000 | 5500 S UNIVERSITY AVE 1429 E 69TH ST 1525 E 66TH PL 1420 E MARQUETTE RD 7152 S ELLIS AVE 1449 E 69TH ST 1408 E 66TH PL 1430 E 75TH ST 1430 E 75TH ST 1431 E 75TH ST 1431 E 77TH ST 1432 E 77TH ST 1433 E 77TH ST 1434 E 77TH ST 1434 E 77TH ST 1435 E 77TH ST 1436 E 77TH ST 1436 E 77TH ST 1436 E 77TH ST 1437 E | Owned by City | PD 43 RT-4 RM-5 RM-5 RM-5 RS-3 RT-4 RM-5 PD 984 B3-2 RS-3 RM-5 RT-4 RM-5 RS-3 B1-3 RM-5 RT-4 RT-4 RT-4 RS-3 RM-5 RT-4 RT-4 RT-4 RS-3 RM-5 RT-4 RT-4 RT-4 RT-4 RT-4 RT-4 RT-5 RM-5 RM-5 RM-5 RM-5 RT-4 RT-4 RT-4 RT-4 RT-4 RT-4 RT-4 RT-4 | 5 HYDE PARK 5 SOUTH SHORE 5 WOODLAWN 5 WOODLAWN 5 GREATER GRAND CROSSING 5 SOUTH SHORE 5 WOODLAWN 5 SOUTH SHORE 5 SOUTH SHORE 5 SOUTH SHORE 5 WOODLAWN 5 WOODLAWN 5 WOODLAWN 5 SOUTH SHORE | Verified Verified Verified Partially Verified Unverified Verified Partially Verified Verified Verified Unverified | | 9/25/1996 - 4/17/1985 - 6/6/1972 |
| 20-15-104-008-0000 20-23-413-014-0000 20-23-420-01-0000 20-23-220-018-0000 20-26-102-039-0000 20-26-102-039-0000 20-23-214-003-0000 20-23-217-003-0000 20-23-217-003-0000 20-26-402-008-0000 20-26-402-008-0000 20-26-402-008-0000 20-23-217-016-0000 20-23-227-034-0000 20-23-227-034-0000 20-23-225-006-0000 20-23-215-010-0000 20-23-412-018-0000 20-23-412-018-0000 20-23-116-013-0000 20-23-120-0000 20-23-120-0000 20-23-120-0000 20-23-120-0000 20-23-116-010000 20-23-120-0000 20-23-120-0000 20-23-120-0000 20-23-120-0000 20-23-220-014-0000 20-23-220-014-0000 20-23-220-014-0000 20-23-220-014-0000 20-23-220-024-0000 20-23-220-024-0000 20-23-23-401-010-0000 20-23-23-401-010-0000 20-23-401-010-0000 20-23-401-010-0000 20-23-200-03-0000 20-23-200-03-0000 20-23-401-010-0000 20-23-200-03-0000 20-23-200-03-0000 20-23-200-03-0000 20-23-200-03-0000 20-23-200-03-0000 20-23-200-03-0000 20-23-200-03-0000 20-23-200-03-0000 20-23-200-03-0000 20-23-200-03-0000 20-23-200-03-0000 20-23-200-03-0000 20-23-200-03-0000 20-23-200-03-0000 20-23-200-03-0000 20-23-200-03-0000 20-23-200-03-0000 20-23-200-03-0000 20-23-200-03-0000 20-23-200-03-0000 20-23-200-03-0000 20-23-200-03-0000 20-23-200-03-0000 20-23-200-03-0000 20-23-200-03-0000 20-23-200-03-0000 20-23-200-03-0000 20-23-200-03-0000 20-23-200-03-0000 20-23-200-03-0000 20-23-200-03-0000 20-23-200-03-0000 20-23-200-03-0000 20-23-200-03-0000 20-23-200-03-0000 20-23-200-03-0000 20-23-200-03-0000 20-23-200-03-0000 20-23-200-03-0000 20-23-200-03-0000 20-23-200-03-0000 20-23-200-03-0000 20-23-200-03-0000 20-23-200-03-0000 20-23-200-03-0000 20-23-200-03-0000 20-23-200-03-0000 20-23-200-03-0000 20-23-200-03-0000 20-23-200-03-0000 20-23-200-03-0000 20-23-200-03-0000 20-23-200-03-0000 20-23-200-03-0000 20-23-200-03-0000 20-23-200-03-0000 20-23-200-03-0000 | 5500 S UNIVERSITY AVE 1429 E 697TH ST 1525 E 667TH PL 1420 E MARQUETTE RD 7152 S ELLIS AVE 7154 S ELLIS AVE 1449 E 697TH ST 1408 E 667TH PL 1310 E 767TH ST 1353 E 757TH ST 1439 E 777TH ST 1439 E 777TH ST 1431 E 77TH ST 1431 E 77TH ST 1431 E 77TH ST 1431 E 667TH PL 1431 E 667TH PL 1431 E 667TH PL 1431 E 74TH ST 1432 E 74TH ST 1425 E MARQUETTE RD 1916 E 73RD ST 1939 S DORCHESTER AVE 1933 S DORCHESTER AVE 1405 E MARQUETTE RD 1450 E MARQUETTE RD 1450 E MARQUETTE RD 1450 E MARQUETTE RD 1441 E MARQUETTE RD 1442 E MARQUETTE RD 1443 E 667TH PL 15736 S DORCHESTER AVE 1708 E 71ST ST 12000 E 71ST ST 16738 S DORCHESTER AVE 1744 S MERRILL AVE 17438 S GREENWOOD AVE | Owned by City | PD 43 RT-4 RM-5 RM-5 RS-3 RT-4 RM-5 PD 984 B3-2 RS-3 RT-4 RM-5 RT-4 RM-5 RT-4 RM-5 RT-4 RT-4 RT-4 RT-4 RT-4 RT-4 RT-4 RT-4 | 5 HYDE PARK 5 SOUTH SHORE 5 WOODLAWN 5 WOODLAWN 5 GREATER GRAND CROSSING 5 GREATER GRAND CROSSING 5 SOUTH SHORE 5 SOUTH SHORE 5 SOUTH SHORE 5 SOUTH SHORE 5 WOODLAWN 5 WOODLAWN 5 WOODLAWN 5 WOODLAWN 6 WOODLAWN 5 SOUTH SHORE | Verified Verified Verified Partially Verified Unverified | | 9/25/1996 - 4/17/1985 - 6/6/1972 |
| 20-15-104-008-0000 20-23-413-014-0000 20-23-413-014-0000 20-23-220-018-0000 20-26-102-039-0000 20-26-102-039-0000 20-23-227-003-0000 20-23-217-003-0000 20-23-217-003-0000 20-26-402-008-0000 20-26-402-008-0000 20-26-402-008-0000 20-23-217-016-0000 20-23-227-034-0000 20-23-227-034-0000 20-23-227-034-0000 20-23-213-010-0000 20-23-412-018-0000 20-23-412-018-0000 20-23-412-018-0000 20-23-116-013-0000 20-23-122-004-0000 20-23-220-014-0000 20-23-220-014-0000 20-23-220-014-0000 20-23-220-014-0000 20-23-220-014-0000 20-23-220-014-0000 20-23-220-014-0000 20-23-220-014-0000 20-23-220-014-0000 20-23-220-014-0000 20-23-220-014-0000 20-23-220-014-0000 20-23-220-014-0000 20-23-220-014-0000 20-23-240-1010-0000 20-23-401-011-00000 20-24-24-28-004-0000 20-25-208-039-0000 20-26-121-015-0000 20-26-421-015-0000 20-23-412-019-0000 20-23-412-019-0000 20-23-412-019-0000 20-23-412-019-0000 | 5500 S UNIVERSITY AVE 1429 E 69TH ST 1525 E 66TH PL 1420 E MARQUETTE RD 7152 S ELLIS AVE 1449 E 69TH ST 1449 E 69TH ST 1449 E 69TH ST 1436 E 66TH PL 1310 E 76TH ST 1353 E 75TH ST 1414 E MARQUETTE RD 6541 S GREENWOOD AVE 1419 E 66TH PL 7700 S BLACKSTONE AVE 2212 E 71ST ST 1916 E 73RD ST 6939 S DORCHESTER AVE 6933 S DORCHESTER AVE 7105 S WOODLAWN AVE 1450 E MARQUETTE RD 1401 E MARQUETTE RD 1402 E MARQUETTE RD 1403 E MARQUETTE RD 1404 E MARQUETTE RD 1405 E MARQUETTE RD 1405 E MARQUETTE RD 1401 E MARQUETTE RD 1402 E MARQUETTE RD 1402 E MARQUETTE RD 1403 E MARQUETTE RD 1404 E MARQUETTE RD 1403 E 66TH PL 6736 S DORCHESTER AVE 1708 E 71ST ST 2200 E 71ST ST 6738 S DORCHESTER AVE 1708 S 71ST ST 6738 S DORCHESTER AVE 1708 S 71ST ST 6738 S DORCHESTER AVE 1739 S GREENWOOD AVE | Owned by City | PD 43 RT-4 RM-5 RM-5 RS-3 RT-4 RM-5 PD 984 B3-2 RS-3 RM-5 RT-4 RM-5 RT-4 RM-5 RT-4 RT-4 RT-4 RT-4 RT-5 RT-4 RT-5 RT-4 RT-4 RT-5 RT-5 RT-4 RT-4 RT-4 RT-5 RT-4 RT-5 RT-4 RT-4 RT-5 RT-5 RT-4 RT-4 RT-5 RT-7 RT-7 RT-7 RT-7 RT-7 RT-7 RT-7 RT-7 | 5 HYDE PARK 5 SOUTH SHORE 5 WOODLAWN 5 WOODLAWN 5 GREATER GRAND CROSSING 5 SOUTH SHORE 5 WOODLAWN 5 SOUTH SHORE 5 WOODLAWN 5 SOUTH SHORE | Verified Verified Verified Partially Verified Unverified | | 9/25/1996 - 4/17/1985 - 6/6/1972 |
| 20-15-104-008-0000 20-23-413-0114-0000 20-23-1226-021-0000 20-23-226-021-0000 20-26-102-039-0000 20-26-102-039-0000 20-23-214-4003-0000 20-23-214-4003-0000 20-23-217-003-0000 20-26-401-019-0000 20-26-401-019-0000 20-26-401-0000 20-23-210-0000 20-23-117-016-0000 20-23-117-016-0000 20-23-117-016-0000 20-23-117-016-0000 20-23-117-016-0000 20-23-117-016-0000 20-23-117-016-0000 20-23-117-016-0000 20-23-117-016-0000 20-23-117-016-0000 20-23-117-016-0000 20-23-117-016-0000 20-23-117-016-0000 20-23-117-016-0000 20-23-117-016-0000 20-23-117-016-0000 20-23-117-016-0000 20-23-117-016-0000 20-23-117-016-0000 20-23-117-016-0000 20-23-117-016-0000 20-23-117-016-0000 20-23-117-016-0000 20-23-117-016-0000 20-23-117-016-0000 20-23-117-016-0000 20-23-117-010000 20-23-117-0000 20-23-117-0000 20-23-117-0000 20-23-117-0000 20-23-117-0000 20-23-117-0000 20-23-117-0000 20-23-117-0000 20-23-117-0000 20-23-117-0000 20-23-117-0000 | 5500 S UNIVERSITY AVE 1429 E 69TH ST 1525 E 66TH PL 1420 E MARQUETTE RD 7152 S ELUS AVE 1449 E 69TH ST 1440 E 69TH ST 1430 E 75TH ST 1353 E 75TH ST 1431 E 75TH ST 1414 E MARQUETTE RD 6541 S GREENWOOD AVE 1449 E 69TH PL 7700 S BLACKSTONE AVE 2212 E 71ST ST 1415 E 71ST ST 6939 S DORCHESTER AVE 6933 S DORCHESTER RD 1400 E MARQUETTE RD 1401 E MARQUETTE RD 1503 S WOODLAWN AVE 1450 E MARQUETTE RD 1401 E 73RD ST 6939 S DORCHESTER AVE 7105 S WOODLAWN AVE 1450 E MARQUETTE RD 1401 E MARQUETTE RD 1402 E MARQUETTE RD 1403 E 66TH PL 6736 S DORCHESTER AVE 1708 E 71ST ST 12000 E 71S | Owned by City | PD 43 RT-4 RM-5 RM-5 RS-3 RT-4 RM-5 PD 984 B3-2 RS-3 RM-5 RT-4 RM-5 RS-3 B1-3 RM-5 RT-4 RT-4 RS-3 RM-5 RT-4 RT-4 RS-3 RM-5 RT-4 RT-4 RT-4 RT-4 RT-4 RT-4 RT-4 RT-4 | 5 HYDE PARK 5 SOUTH SHORE 5 WOODLAWN 5 WOODLAWN 5 GREATER GRAND CROSSING 5 SOUTH SHORE 5 WOODLAWN 5 SOUTH SHORE 5 SOUTH SHORE 5 SOUTH SHORE 5 WOODLAWN 5 WOODLAWN 5 WOODLAWN 5 SOUTH SHORE 5 WOODLAWN 5 WOODLAWN 5 WOODLAWN 5 WOODLAWN 5 WOODLAWN 5 SOUTH SHORE | Verified Verified Verified Verified Unverified | | 9/25/1996 - 4/17/1985 - 6/6/1972 |
| 20-15-104-008-0000 20-23-413-0114-0000 20-23-413-0114-0000 20-23-226-021-0000 20-26-102-039-0000 20-26-102-039-0000 20-23-214-003-0000 20-23-217-03-0000 20-23-217-03-0000 20-26-401-019-0000 20-26-401-019-0000 20-26-421-002-0000 20-23-217-016-0000 20-23-217-016-0000 20-23-217-016-0000 20-23-217-016-0000 20-23-217-010-0000 20-23-217-010-0000 20-23-412-010-0000 20-23-412-010-0000 20-23-412-010-0000 20-23-212-010-0000 20-23-212-010-0000 20-23-212-010-0000 20-23-212-010-0000 20-23-212-010-0000 20-23-112-010-0000 20-23-112-010-0000 20-23-112-010-0000 20-23-112-010-0000 20-23-112-010-0000 20-23-112-010-0000 20-23-112-010-0000 20-23-112-010-0000 20-23-112-010-0000 20-23-112-010-0000 20-23-112-010-0000 20-23-112-010-0000 20-23-112-010-0000 20-23-112-010-0000 20-23-112-010-0000 20-23-112-010-0000 20-23-112-010-0000 20-23-112-010-0000 20-23-112-010-0000 20-23-112-010-0000 20-23-112-010-0000 20-23-112-010-0000 20-23-112-010-0000 20-23-112-010-0000 20-23-112-010-0000 20-23-112-010-0000 20-23-112-010-0000 20-23-112-010-0000 20-23-112-010-0000 20-23-112-010-0000 20-23-112-010-0000 20-23-112-010-0000 20-23-112-010-0000 20-23-112-010-0000 20-23-112-010-0000 20-23-112-010-0000 20-23-112-010-0000 20-23-112-010-0000 | 5500 S UNIVERSITY AVE 1429 E 69TH ST 1525 E 66TH PL 1420 E MARQUETTE RD 7154 S ELLIS AVE 1449 E 69TH ST 1408 E 66TH PL 1430 E 75TH ST 1438 E 75TH ST 1439 E 77TH ST 1431 E 77TH ST 1432 E 77TH ST 1432 E 77TH ST 1431 E 77TH ST 1432 E 77TH ST 1432 E 77TH ST 1431 E 77TH ST 1432 E 77TH ST 1432 E 77TH ST 1433 E 77TH ST 1434 E 77TH ST 1435 E 77TH ST 1436 E 77TH ST 1436 E 77TH ST 1437 E 77TH ST 1438 E 77TH ST 1438 E 77TH ST 1439 E 77TH ST 1430 E 77TH ST 1430 E 77TH ST 1431 E 77TH ST 1432 E 77TH ST 1433 E 77TH ST 1434 E 77TH ST 1435 E 77TH ST 1436 E 77TH ST 1436 E 77TH ST 1437 E 77TH ST 1438 E 77TH ST 1439 E 77TH ST 1439 E 77TH ST 1439 E 77TH ST 1439 E 77TH ST 1430 E | Owned by City | PD 43 RT-4 RM-5 RM-5 RS-3 RT-4 RM-5 PD 984 B3-2 RS-3 RM-5 RT-4 RM-5 RS-3 B1-3 RM-5 RT-4 RT-4 RT-4 RT-4 RT-5 RT-4 RT-5 RT-4 RT-4 RT-5 RT-4 RT-6 RT-7 RT-1 RT-1 RT-1 RT-1 RT-1 RT-1 RT-1 RT-1 | 5 HYDE PARK 5 SOUTH SHORE 5 WOODLAWN 5 WOODLAWN 5 GREATER GRAND CROSSING 5 GREATER GRAND CROSSING 5 SOUTH SHORE 5 WOODLAWN 5 SOUTH SHORE | Verified Verified Verified Partially Verified Unverified Verified Verified Verified | | 9/25/1996 - 4/17/1985 - 6/6/1972 |
| 20-15-104-008-0000 20-23-413-014-0000 20-23-413-014-0000 20-23-220-018-0000 20-26-102-039-0000 20-26-102-039-0000 20-23-227-003-0000 20-23-217-003-0000 20-23-217-003-0000 20-26-402-008-0000 20-26-402-008-0000 20-26-402-008-0000 20-23-217-016-0000 20-23-220-017-0000 20-23-217-016-0000 20-23-227-034-0000 20-23-227-034-0000 20-23-213-010-0000 20-23-412-018-0000 20-23-412-018-0000 20-23-412-018-0000 20-23-116-013-0000 20-23-120-0000 20-23-120-0000 20-23-120-0000 20-23-116-010-0000 20-23-220-014-0000 20-23-220-014-0000 20-23-220-014-0000 20-23-220-014-0000 20-23-220-014-0000 20-23-220-014-0000 20-23-220-014-0000 20-23-210-010-0000 20-23-401-010-0000 20-23-401-010-0000 20-23-401-010-0000 20-23-401-010-0000 20-23-401-010-0000 20-23-401-010-0000 20-23-401-010-0000 20-23-401-010-0000 20-23-412-019-0000 20-23-412-019-0000 20-23-226-005-0000 20-23-226-005-0000 20-23-226-005-0000 20-23-226-005-0000 | 5500 S UNIVERSITY AVE 1429 E 697TH ST 1525 E 667TH PL 1420 E MARQUETTE RD 7152 S ELLIS AVE 7154 S ELLIS AVE 1449 E 697TH ST 1430 E 757TH ST 1430 E 757TH ST 1430 E 757TH ST 1431 E 757TH ST 1431 E 757TH ST 1431 E 757TH ST 1432 E 715T ST 1434 E 667TH PL 1431 E 667TH PL 1431 E 757TH ST 1441 E MARQUETTE RD 6541 S GREENWOOD AVE 1419 E 667TH PL 1419 E 667TH PL 1425 E MARQUETTE RD 1916 E 73RD ST 6939 S DORCHESTER AVE 6933 S DORCHESTER AVE 1405 E MARQUETTE RD 1442 E MARQUETTE RD 1443 E 667TH PL 6736 S DORCHESTER AVE 1708 E 71ST ST 12000 E 71ST ST 6738 S DORCHESTER AVE 1744 S MERRILL AVE 7339 S GREENWOOD AVE 1441 E 77TH ST 6935 S DORCHESTER AVE 6411 S BLACKSTONE AVE 6411 S BLACKSTONE AVE | Owned by City | PD 43 RT-4 RM-5 RM-5 RS-3 RT-4 RM-5 RS-3 RT-4 RM-5 RS-3 RM-5 RT-4 RM-5 RT-4 RM-5 RT-4 RT-4 RT-4 RT-4 RT-5 RT-4 RT-5 RT-4 RT-4 RT-7 RT-7 RT-8 RT-8 RT-9 RT-1 RT-1 | 5 HYDE PARK 5 SOUTH SHORE 5 WOODLAWN 5 WOODLAWN 5 GREATER GRAND CROSSING 5 GREATER GRAND CROSSING 5 SOUTH SHORE 5 SOUTH SHORE 5 SOUTH SHORE 5 WOODLAWN 5 WOODLAWN 5 WOODLAWN 5 WOODLAWN 6 WOODLAWN 6 SOUTH SHORE 5 SOUTH SHORE 5 SOUTH SHORE 5 SOUTH SHORE 6 SOUTH SHORE 6 SOUTH SHORE 7 SOUTH SHORE 8 SOUTH SHORE 9 SOUTH SHORE 9 SOUTH SHORE 10 SOUTH SHORE | Verified Verified Verified Partially Verified Unverified Verified Unverified Verified Verified Verified Verified Verified | | 9/25/1996 - 4/17/1985 - 6/6/1972 |
| 20-15-104-008-0000 20-23-413-011-0000 20-23-122-0118-0000 20-26-102-039-0000 20-26-102-039-0000 20-23-212-018-0000 20-23-214-4003-0000 20-23-214-4003-0000 20-23-21-102-0000 20-23-21-102-0000 20-23-21-102-0000 20-23-21-102-0000 20-23-21-0000 20-23-117-016-0000 20-23-117-016-0000 20-23-117-016-0000 20-23-117-016-0000 20-23-117-016-0000 20-23-117-016-0000 20-23-117-016-0000 20-23-117-016-0000 20-23-117-016-0000 20-23-117-016-0000 20-23-117-016-0000 20-23-117-016-0000 20-23-117-016-0000 20-23-117-016-0000 20-23-117-016-0000 20-23-117-016-0000 20-23-117-016-0000 20-23-117-016-0000 20-23-117-016-0000 20-23-117-016-0000 20-23-117-016-0000 20-23-117-016-0000 20-23-117-016-0000 20-23-117-016-0000 20-23-117-016-0000 20-23-117-016-0000 20-23-117-016-0000 20-23-117-016-0000 20-23-117-016-0000 20-23-117-016-0000 20-23-117-016-0000 20-23-117-016-0000 20-23-117-0000 20-23-117-0000 20-23-117-0000 20-23-117-0000 20-23-117-0000 20-23-117-0000 20-23-117-0000 20-23-117-0000 20-23-117-0000 20-23-117-0000 20-23-117-0000 20-23-117-0000 20-23-117-0000 20-23-117-0000 20-23-117-0000 20-23-117-0000 20-23-117-0000 20-23-117-0000 20-23-117-0000 20-23-117-0000 20-23-117-0000 20-23-117-0000 20-23-117-0000 20-23-117-0000 20-23-117-0000 | 5500 S UNIVERSITY AVE 1429 E 69TH ST 1525 E 66TH PL 1420 E MARQUETTE RD 7152 S ELUS AVE 1449 E 69TH ST 1408 E 66TH PL 1408 E 66TH PL 14108 E 66TH PL 14108 E 66TH PL 14108 E 66TH PT 14109 E 77TH ST 1414 E MARQUETTE RD 1419 E 66TH PL 1700 S BLACKSTONE AVE 2212 E 71ST ST 1415 E 71ST ST 1416 E 73RD ST 1417 E 71S S WOODLAWN AVE 1450 E MARQUETTE RD 1516 E 73RD ST 1518 E 71ST ST 1518 E 71ST ST 1519 S WOODLAWN AVE 1450 E MARQUETTE RD 1401 E MARQUETTE RD 1402 E MARQUETTE RD 1402 E MARQUETTE RD 1403 E 80TH PL 1405 E MARQUETTE RD 1404 E 71ST ST 1503 S DORCHESTER AVE 1524 E MARQUETTE RD 1404 E 71ST ST 1503 S DORCHESTER AVE 1524 E MARQUETTE RD 1503 S DORCHESTER AVE 1521 E MARQUETTE RD 1503 S DORCHESTER AVE 1521 E MARQUETTE RD 1503 S DORCHESTER RVE 1521 E MARQUETTE RD 1504 S B BLACKSTONE AVE 1521 E MARQUETTE RD 1508 S BLACKSTONE AVE 1521 E MARQUETTE RD 1508 S BLACKSTONE AVE 1521 E MARQUETTE RD 1508 S BLACKSTONE AVE 1521 E MARQUETTE RD | Owned by City | PD 43 RT-4 RM-5 RM-5 RS-3 RT-4 RM-5 PD 984 B3-2 RS-3 RT-4 RM-5 RT-4 RM-5 RS-3 B1-3 RM-5 RT-4 RT-4 RS-3 RM-5 RT-4 RT-4 RS-3 RM-5 RT-4 RT-4 RS-3 RM-5 RT-4 RT-4 RT-4 RT-4 RS-3 RM-5 RT-4 RT-4 RT-5 RM-5 RT-4 RT-4 RT-4 RT-5 RM-5 RM-5 RT-4 RT-4 RT-4 RT-5 RM-5 RM-5 RT-4 RT-4 RT-4 RT-4 RT-5 RM-5 RM-5 RM-5 RT-4 RT-4 RT-4 RT-4 RT-4 RT-4 RT-4 RT-4 | 5 HYDE PARK 5 SOUTH SHORE 5 WOODLAWN 5 WOODLAWN 5 GREATER GRAND CROSSING 5 SOUTH SHORE 5 WOODLAWN 5 SOUTH SHORE 5 SOUTH SHORE 5 SOUTH SHORE 5 WOODLAWN 5 WOODLAWN 5 SOUTH SHORE 6 SOUTH SHORE 5 SOUTH SHORE 6 SOUTH | Verified Verified Verified Verified Unverified | | 9/25/1996 - 4/17/1985 - 6/6/1972 |
| 20-15-104-008-0000 20-23-413-0114-0000 20-23-413-0114-0000 20-23-226-021-0000 20-26-102-039-0000 20-26-102-039-0000 20-23-214-003-0000 20-23-217-03-0000 20-23-217-03-0000 20-26-401-019-0000 20-26-401-019-0000 20-26-421-002-0000 20-23-217-016-0000 20-23-227-034-0000 20-23-227-034-0000 20-23-227-034-0000 20-23-217-010-0000 20-23-412-009-0000 20-23-412-009-0000 20-23-412-010-0000 20-23-212-00000 20-23-212-00000 20-23-212-00000 20-23-212-00000 20-23-212-00000 20-23-122-00000 20-23-122-00000 20-23-121-00000 20-23-121-010-0000 20-23-121-010-0000 20-23-121-010-0000 20-23-121-010-0000 20-23-121-010-0000 20-23-121-010-0000 20-23-121-010-0000 20-23-121-010-0000 20-23-121-010-0000 20-23-121-010-0000 20-23-121-010-0000 20-23-121-010-0000 20-23-121-010-0000 20-23-121-010-0000 20-23-121-010-0000 20-23-121-010-0000 20-23-121-010-0000 20-23-121-010-0000 20-23-121-010-0000 20-23-121-010-0000 20-23-121-010-0000 20-23-121-010-0000 20-23-121-010-0000 20-23-121-010-0000 20-23-121-010-0000 20-23-121-010-0000 20-23-121-010-0000 20-23-121-010-0000 20-23-121-010-0000 20-23-121-010-0000 20-23-121-010-0000 20-23-121-010-0000 20-23-121-010-0000 20-23-121-010-0000 20-23-121-010-0000 20-23-121-010-0000 20-23-121-010-0000 20-23-121-010-0000 20-23-121-010-0000 20-23-121-010-0000 20-23-121-010-0000 20-23-121-010-0000 20-23-121-010-0000 20-23-121-010-0000 | 5500 S UNIVERSITY AVE 1429 E 69TH ST 1525 E 66TH PL 1420 E MARQUETTE RD 7154 S ELLIS AVE 1449 E 69TH ST 1408 E 66TH PL 1430 E 75TH ST 1438 E 75TH ST 1439 E 77TH ST 1430 S BLACKSTONE AVE 1450 E MARQUETTE RD 1450 S WOODLAWN AVE 1450 E MARQUETTE RD 1403 E 66TH PL 6736 S DORCHESTER AVE 1404 E MARQUETTE RD 1403 E 66TH PL 6736 S DORCHESTER AVE 1408 E 71ST ST 1200 E 71ST | Owned by City | PD 43 RT-4 RM-5 RM-5 RS-3 RT-4 RM-5 PD 984 B3-2 RS-3 RM-5 RT-4 RM-5 RS-3 B1-3 RM-5 RT-4 RT-4 RT-4 RT-4 RT-5 RT-4 RT-5 RT-4 RT-4 RT-5 RT-4 RT-4 RT-7 RT-4 RT-8 RT-1 RT-4 RT-1 RT-1 RT-1 RT-1 RT-1 RT-1 RT-1 RT-1 | 5 HYDE PARK 5 SOUTH SHORE 5 WOODLAWN 5 WOODLAWN 5 GREATER GRAND CROSSING 5 GREATER GRAND CROSSING 5 SOUTH SHORE 5 WOODLAWN 5 WOODLAWN 5 WOODLAWN 5 WOODLAWN 5 WOODLAWN 5 WOODLAWN 5 SOUTH SHORE 6 SOUTH SHORE | Verified Verified Verified Partially Verified Unverified | | 9/25/1996 - 4/17/1985 - 6/6/1972 |
| 20-15-104-008-0000 20-23-413-014-0000 20-23-413-014-0000 20-23-220-018-0000 20-26-102-039-0000 20-26-102-039-0000 20-23-217-003-0000 20-23-217-003-0000 20-23-217-003-0000 20-26-402-0000 20-26-402-0000 20-26-402-0000 20-23-217-016-0000 20-23-227-034-0000 20-23-227-034-0000 20-23-225-006-0000 20-23-218-0000 20-23-218-0000 20-23-412-018-0000 20-23-412-018-0000 20-23-412-018-0000 20-23-220-019-0000 20-23-220-019-0000 20-23-220-019-0000 20-23-220-019-0000 20-23-220-019-0000 20-23-220-019-0000 20-23-220-019-0000 20-23-220-019-0000 20-23-220-019-0000 20-23-210-010-0000 20-23-210-010-0000 20-23-210-010-0000 20-23-210-010-0000 20-23-210-010-0000 20-23-210-010-0000 20-23-210-010-0000 20-23-210-010-0000 20-23-210-010-0000 20-23-210-010-0000 20-23-210-010-0000 20-23-210-010-0000 20-23-210-010-0000 20-23-204-007-0000 20-23-204-007-0000 20-23-204-007-0000 20-23-204-007-0000 20-23-204-007-0000 20-23-204-007-0000 20-23-204-007-0000 20-23-204-007-0000 20-25-202-204-0000 20-25-202-204-0000 20-25-202-204-0000 20-25-202-204-0000 20-25-202-204-0000 20-25-202-204-0000 20-25-202-204-0000 20-25-202-204-0000 20-26-421-001-0000 | 5500 S UNIVERSITY AVE 1429 E 697H ST 1525 E 667TH PL 1420 E MARQUETTE RD 7152 S ELLIS AVE 7154 S ELLIS AVE 1449 E 697H ST 1408 E 667TH PL 1310 E 767TH ST 1333 E 757TH ST 1439 E 777TH ST 1439 E 777TH ST 1431 E 77TH ST 1431 E 77TH ST 1431 E 77TH ST 1432 E 71ST ST 1425 E MARQUETTE RD 6541 S GREENWOOD AVE 1419 E 667TH PL 1700 S BLACKSTONE AVE 2212 E 71ST ST 1425 E MARQUETTE RD 1916 E 73RD ST 6939 S DORCHESTER AVE 6933 S DORCHESTER AVE 1405 E MARQUETTE RD 1442 E MARQUETTE RD 1443 E 667TH PL 6736 S DORCHESTER AVE 1708 E 71ST ST 2200 E 71ST ST 6738 S DORCHESTER AVE 1744 S MERRILL AVE 1744 S MERRILL AVE 1745 S DORCHESTER AVE 1745 S DORCHESTER AVE 16415 S DORCHESTER AVE 16415 S DORCHESTER AVE 16415 S DORCHESTER AVE 16415 S BLACKSTONE AVE 1512 E MARQUETTE RD 1708 S BLACKSTONE AVE 1713 S PACKTON AVE 1143 E 77TH ST | Owned by City | PD 43 RT-4 RM-5 RM-5 RS-3 RT-4 RM-5 RS-3 RT-4 RM-5 RS-3 RM-5 RT-4 RM-5 RT-4 RM-5 RS-3 B1-3 RM-5 RT-4 RT-4 RT-4 RT-4 RT-5 RT-4 RT-5 RT-4 RT-4 RT-4 RT-5 RM-5 RT-4 RT-4 RT-4 RT-5 RT-4 RT-4 RT-4 RT-5 RT-4 RT-5 RT-4 RT-4 RT-4 RT-4 RT-5 RT-4 RT-4 RT-5 RT-5 RT-4 RT-7 RT-1 RT-1 RT-1 RT-1 RT-1 RT-1 RT-1 RT-1 | 5 HYDE PARK 5 SOUTH SHORE 5 WOODLAWN 5 WOODLAWN 5 GREATER GRAND CROSSING 5 GREATER GRAND CROSSING 5 SOUTH SHORE 5 SOUTH SHORE 5 SOUTH SHORE 5 SOUTH SHORE 5 WOODLAWN 5 WOODLAWN 5 WOODLAWN 6 WOODLAWN 6 WOODLAWN 6 SOUTH SHORE 6 SOUTH SHORE 7 SOUTH SHORE 8 SOUTH SHORE 9 SOUTH SHORE 10 SOUTH SHORE 11 SHORE 11 SHORE 12 SOUTH SHORE 13 SOUTH SHORE 14 SOUTH SHORE 15 SOUTH SHORE | Verified Verified Verified Partially Verified Unverified | | 9/25/1996 - 4/17/1985 - 6/6/1972 |
| 20-15-104-008-0000 20-23-413-011-0000 20-23-122-0118-0000 20-26-102-039-0000 20-26-102-039-0000 20-23-212-018-0000 20-23-214-003-0000 20-23-414-003-0000 20-23-414-003-0000 20-26-401-019-0000 20-26-401-019-0000 20-23-210-0000 20-23-117-016-0000 20-23-117-016-0000 20-23-117-016-0000 20-23-117-016-0000 20-23-117-016-0000 20-23-117-016-0000 20-23-117-016-0000 20-23-117-016-0000 20-23-117-016-0000 20-23-117-016-0000 20-23-117-016-0000 20-23-117-016-0000 20-23-117-016-0000 20-23-117-016-0000 20-23-117-016-0000 20-23-117-016-0000 20-23-117-016-0000 20-23-117-016-0000 20-23-117-016-0000 20-23-117-016-0000 20-23-117-016-0000 20-23-117-016-0000 20-23-117-016-0000 20-23-117-016-0000 20-23-117-016-0000 20-23-117-016-0000 20-23-117-016-0000 20-23-117-016-0000 20-23-117-016-0000 20-23-117-016-0000 20-23-117-016-0000 20-23-117-016-0000 20-23-117-016-0000 20-23-117-016-0000 20-23-117-016-0000 20-23-117-016-0000 20-23-117-016-0000 20-23-117-016-0000 20-26-117-016-0000 20-26-117-016-0000 20-26-117-016-0000 20-26-117-016-0000 20-26-117-016-0000 20-26-117-016-0000 20-26-117-016-0000 20-26-117-016-0000 20-26-117-016-0000 20-26-117-016-0000 20-26-117-016-0000 20-26-117-016-0000 20-26-117-016-0000 20-26-117-016-0000 20-26-117-016-0000 20-26-117-016-0000 20-26-117-016-0000 20-26-117-016-0000 20-26-117-016-0000 20-26-117-016-0000 20-26-117-016-0000 20-26-117-016-0000 20-26-117-016-0000 20-26-117-016-0000 20-26-117-016-0000 20-26-117-016-0000 20-26-117-016-0000 20-26-117-016-0000 20-26-117-016-0000 20-26-117-016-0000 20-26-117-016-0000 20-26-117-016-0000 20-26-117-016-0000 20-26-117-016-0000 20-26-117-016-0000 20-26-117-016-0000 20-26-117-016-0000 20-26-117-016-0000 20-26-117-016-0000 20-26-117-016-0000 20-26-117-016-0000 20-26-117-016-0000 20-26-117-016-0000 20-26-117-016-0000 20-26-117-016-0000 20-26-117-016-0000 20-26-117-016-0000 20-26-117-016-0000 20-26-117-016-0000 20-26-117-016-0000 20-26-117-016-0000 | 5500 S UNIVERSITY AVE 1429 E 69TH ST 1525 E 66TH PL 1420 E MARQUETTE RD 7152 S ELLIS AVE 1449 E 69TH ST 1408 E 66TH PL 1408 E 66TH PL 14108 E 66TH PL 14108 E 66TH PL 14108 E 66TH PL 14109 E 7TH ST 1414 E MARQUETTE RD 1419 E 66TH PL 14700 S BLACKSTONE AVE 2212 E 71ST ST 1412 E MARQUETTE RD 1916 E 73RD ST 16939 S DORCHESTER AVE 1903 S DORCHESTER AVE 1405 E MARQUETTE RD 1404 E MARQUETTE RD 1405 E MARQUETTE RD 1406 E 73RD ST 1410 E MARQUETTE RD 1407 E MARQUETTE RD 1408 E MARQUETTE RD 1408 E MARQUETTE RD 1409 E MARQUETTE RD 1401 E MARQUETTE RD 1402 E MARQUETTE RD 1403 E 50RCHESTER AVE 1405 E MARQUETTE RD 1404 E MARQUETTE RD 1405 E SORCHESTER AVE 1406 E MARQUETTE RD 1407 E MARQUETTE RD 1408 S DRECKLE AVE 1408 E 71ST ST 12000 E 71S | Owned by City | PD 43 RT-4 RM-5 RM-5 RS-3 RT-4 RM-5 PD 984 B3-2 RS-3 RT-4 RM-5 RS-3 B1-3 RM-5 RT-4 RM-5 RT-4 RT-4 RS-3 RM-5 RT-4 RT-4 RS-3 RM-5 RT-4 RT-4 RT-4 RS-3 RM-5 RT-4 RT-4 RT-5 RM-5 RM-5 RT-4 RT-4 RM-5 RM-5 RM-5 RM-5 RM-5 RM-5 RM-5 RM-5 | 5 HYDE PARK 5 SOUTH SHORE 5 WOODLAWN 5 WOODLAWN 5 GREATER GRAND CROSSING 5 SOUTH SHORE 5 WOODLAWN 5 SOUTH SHORE | Verified Verified Verified Verified Unverified | | 9/25/1996 - 4/17/1985 - 6/6/1972 - |
| 20-15-104-008-0000 20-23-413-0114-0000 20-23-1226-021-0000 20-23-220-018-0000 20-26-102-039-0000 20-26-102-039-0000 20-23-214-003-0000 20-23-217-003-0000 20-26-401-019-0000 20-26-401-019-0000 20-26-401-019-0000 20-23-210-017-0000 20-23-217-016-0000 20-23-220-017-0000 20-23-227-034-0000 20-23-227-034-0000 20-23-227-034-0000 20-23-412-009-0000 20-23-412-009-0000 20-23-412-019-0000 20-23-412-019-0000 20-23-220-019-0000 20-23-220-019-0000 20-23-23-20-019-0000 20-23-23-20-019-0000 20-23-23-20-019-0000 20-23-23-20-019-0000 20-23-23-20-019-0000 20-23-23-20-019-0000 20-23-23-019-0000 20-23-23-019-0000 20-23-23-019-0000 20-23-23-019-0000 20-23-23-019-0000 20-23-23-019-0000 20-23-23-019-0000 20-23-23-019-0000 20-23-23-019-0000 20-23-23-019-0000 20-23-23-019-0000 20-23-24-019-0000 20-23-24-019-0000 20-23-204-0000 20-23-204-0000 20-23-204-0000 20-23-204-0000 20-23-204-0000 20-23-204-0000 20-23-204-0000 20-23-204-0000 20-23-204-0000 20-23-204-0000 20-23-204-0000 20-23-204-0000 20-23-204-0000 20-23-204-0000 20-23-204-0000 20-23-204-0000 20-23-204-0000 20-23-204-0000 20-23-204-0000 20-23-204-0000 20-23-204-0000 20-23-204-0000 20-23-204-0000 20-23-204-0000 20-23-204-0000 20-23-204-0000 20-23-204-0000 20-23-204-0000 20-23-204-0000 20-23-204-0000 20-23-204-0000 20-23-204-0000 20-23-204-0000 20-23-204-0000 20-23-204-0000 20-23-204-0000 20-23-204-0000 20-23-204-0000 20-23-204-0000 20-23-204-0000 20-23-204-0000 20-23-204-0000 20-23-204-0000 20-23-204-0000 20-23-204-0000 20-23-204-0000 20-23-204-0000 20-23-204-0000 20-23-204-0000 20-23-204-0000 20-23-204-0000 20-23-204-0000 20-23-204-0000 20-23-204-0000 20-23-204-0000 20-23-204-0000 20-23-204-0000 20-23-204-0000 20-23-204-0000 20-23-204-0000 20-23-204-0000 20-23-204-0000 20-23-204-0000 20-23-204-0000 20-23-204-0000 20-23-204-0000 20-23-204-0000 20-23-204-0000 20-23-204-0000 20-23-204-0000 20-23-204-0000 20-23-204-0000 20-23-204-0000 20-23-204-0000 20-23-204-0000 20-23-204-0000 20-23-204-0000 20-23-204-0000 20-23-204-0000 | 5500 S UNIVERSITY AVE 1429 E 69TH ST 1525 E 66TH PL 1420 E MARQUETTE RD 7154 S ELLIS AVE 1449 E 69TH ST 1408 E 66TH PL 1410 E 69TH ST 1408 E 66TH PL 1410 E 69TH ST 1408 E 66TH PL 1410 E 77TH ST 1439 E 66TH PL 7700 S BLACKSTONE AVE 2212 E 71ST ST 1491 E 66TH PL 7700 S BLACKSTONE AVE 2212 E 71ST ST 1491 E 67TH RD 1916 E 73RD ST 6939 S DORCHESTER AVE 6933 S DORCHESTER AVE 7105 S WOODLAWN AVE 1450 E MARQUETTE RD 1405 E MARQUETTE RD 1405 E MARQUETTE RD 1404 E MARQUETTE RD 1404 E MARQUETTE RD 1405 E SODRCHESTER AVE 1400 E MARQUETTE RD 1401 E MARQUETTE RD 1402 E MARQUETTE RD 1403 E 66TH PL 6736 S DORCHESTER AVE 1708 E 71ST ST 2200 E 71ST ST 2200 E 71ST ST 2200 E 71ST ST 2200 E 71ST ST 239 S GREENWOOD AVE 1441 E 77TH ST 239 S GREENWOOD AVE 1441 E 77TH ST 1503 S DORCHESTER AVE 6857 S DORCHESTER AVE 6857 S DORCHESTER AVE 6857 S DORCHESTER AVE 6857 S DORCHESTER AVE 1431 E BLACKSTONE AVE 1132 S SOUTH CHICAGO AVE 1433 E 77TH ST 7051 S KIMBARK AVE 6751 S SOUTH CHICAGO AVE | Owned by City | PD 43 RT-4 RM-5 RM-5 RS-3 RT-4 RM-5 PD 984 B3-2 RS-3 RM-5 RT-4 RM-5 RS-3 B1-3 RM-5 RT-4 RT-4 RT-4 RT-4 RT-5 RT-4 RT-4 RT-4 RT-5 RT-4 RT-4 RT-4 RT-5 RM-5 RT-4 RT-4 RT-7 RT-4 RT-8 RT-1 RT-1 RT-1 RT-1 RT-1 RT-1 RT-1 RT-1 | 5 HYDE PARK 5 SOUTH SHORE 5 WOODLAWN 5 WOODLAWN 5 GREATER GRAND CROSSING 5 GREATER GRAND CROSSING 5 SOUTH SHORE 5 WOODLAWN 5 SOUTH SHORE 6 GREATER GRAND CROSSING 6 SOUTH SHORE 6 GREATER GRAND CROSSING 6 SOUTH SHORE 6 SOUTH SHORE 6 GREATER GRAND CROSSING 6 SOUTH SHORE | Verified Verified Verified Partially Verified Unverified | | 9/25/1996 - 4/17/1985 - 6/6/1972 - |
| 20-15-104-008-0000 20-23-413-0114-0000 20-23-1226-021-0000 20-23-220-018-0000 20-26-102-039-0000 20-23-210-0000 20-23-214-003-0000 20-23-217-03-0000 20-26-401-019-0000 20-23-217-0000 20-23-217-0000 20-23-210-0000 20-23-117-016-0000 20-23-117-016-0000 20-23-117-016-0000 20-23-117-016-0000 20-23-117-016-0000 20-23-117-016-0000 20-23-117-016-0000 20-23-117-016-0000 20-23-117-016-0000 20-23-117-016-0000 20-23-117-016-0000 20-23-117-016-0000 20-23-117-016-0000 20-23-116-013-0000 20-23-116-013-0000 20-23-116-013-0000 20-23-116-013-0000 20-23-116-013-0000 20-23-116-013-0000 20-23-116-013-0000 20-23-116-013-0000 20-23-116-013-0000 20-23-116-013-0000 20-23-116-013-0000 20-23-116-010-0000 20-23-116-010-0000 20-23-116-010-0000 20-23-116-010-0000 20-23-116-010-0000 20-23-116-010-0000 20-23-116-010-0000 20-23-116-010-0000 20-23-116-010-0000 20-23-116-010-0000 20-23-116-010-0000 20-23-116-010-0000 20-23-116-010-0000 20-23-116-010-0000 20-23-116-010-0000 20-23-116-010-0000 20-23-116-010-0000 20-23-116-010-0000 20-23-116-010-0000 20-23-110-0000 20-23-110-0000 20-23-110-0000 20-23-110-0000 20-23-110-0000 20-23-110-0000 20-23-110-0000 20-23-110-0000 20-23-110-0000 20-23-110-0000 20-23-110-0000 20-23-110-0000 20-23-110-0000 20-23-110-0000 20-23-110-0000 20-23-110-0000 20-23-110-0000 20-23-110-0000 20-23-110-0000 20-23-110-0000 20-23-110-0000 20-23-110-0000 20-23-110-0000 20-23-110-0000 20-23-110-0000 20-23-110-0000 20-23-110-0000 20-23-110-0000 20-23-110-0000 20-23-110-0000 20-23-110-0000 20-23-110-0000 20-23-110-0000 20-23-110-0000 20-23-110-0000 20-23-110-0000 20-23-110-0000 20-23-110-0000 20-23-110-0000 20-23-110-0000 20-23-110-0000 20-23-110-0000 20-23-110-0000 20-23-110-0000 20-23-110-0000 20-23-110-0000 20-23-110-0000 20-23-110-0000 20-23-110-0000 20-23-110-0000 20-23-110-0000 20-23-110-0000 20-23-110-0000 20-23-110-0000 | 5500 S UNIVERSITY AVE 1429 E 69TH ST 1525 E 66TH PL 1420 E MARQUETTE RD 7152 S ELLIS AVE 1449 E 69TH ST 1449 E 69TH ST 1449 E 69TH ST 1449 E 69TH ST 1430 E 75TH ST 1353 E 75TH ST 1353 E 75TH ST 1414 E MARQUETTE RD 6541 S GREENWOOD AVE 1419 E 66TH PL 7700 S BLACKSTONE AVE 2212 E 71ST ST 1916 E 73RD ST 6939 S DORCHESTER AVE 6933 S DORCHESTER AVE 6933 S DORCHESTER RD 1402 E MARQUETTE RD 1404 E MARQUETTE RD 1405 E MARQUETTE RD 1405 E MARQUETTE RD 1405 E MARQUETTE RD 1407 E MARQUETTE RD 1407 E MARQUETTE RD 1408 F ORCHESTER AVE 1708 S WOODLAWN AVE 1408 E MARQUETTE RD 1409 E MARQUETTE RD 1401 E MARQUETTE RD 1401 E MARQUETTE RD 1402 E MARQUETTE RD 1403 E 66TH PL 6736 S DORCHESTER AVE 1708 S ORCHESTER AVE 1708 S ORCHESTER AVE 1708 S ORCHESTER AVE 1708 S ORCHESTER AVE 1708 S GREENWOOD AVE 1411 E 77TH ST 16935 S DORCHESTER AVE 1411 E MARQUETTE RD 1421 E MARQUETTE RD 1433 E 7TH ST 1708 S BLACKSTONE AVE 1133 E 7TH ST 1701 S KIMBARK AVE 1671 S SOUTH CHICAGO AVE 1433 E 7TH ST | Owned by City | PD 43 RT-4 RM-5 RM-5 RS-3 RT-4 RM-5 PD 984 B3-2 RS-3 RM-5 RT-4 RM-5 RS-3 RM-5 RT-4 RT-4 RS-3 RM-5 RM-5 RM-5 RM-5 RM-5 RM-5 RM-5 RM-5 | 5 HYDE PARK 5 SOUTH SHORE 5 WOODLAWN 5 WOODLAWN 5 GREATER GRAND CROSSING 5 SOUTH SHORE 5 WOODLAWN 5 SOUTH SHORE 5 GREATER GRAND CROSSING 5 SOUTH SHORE 5 SOUTH SHORE 5 GREATER GRAND CROSSING 5 SOUTH SHORE 5 SOUTH SHORE 5 GREATER GRAND CROSSING 5 SOUTH SHORE | Verified Verified Verified Verified Unverified | | 9/25/1996 - 4/17/1985 - 6/6/1972 |
| 20-15-104-008-0000 20-23-413-0114-0000 20-23-1226-021-0000 20-23-220-018-0000 20-26-102-039-0000 20-26-102-039-0000 20-23-414-003-0000 20-23-414-003-0000 20-23-217-003-0000 20-26-401-019-0000 20-26-401-019-0000 20-23-210-0000 20-23-210-0000 20-23-2117-016-0000 20-23-217-034-0000 20-23-217-034-0000 20-23-217-034-0000 20-23-217-034-0000 20-23-217-034-0000 20-23-217-034-0000 20-23-412-006-0000 20-23-412-006-0000 20-23-412-006-0000 20-23-210-0000 20-23-210-0000 20-23-210-0000 20-23-210-0000 20-23-210-0000 20-23-210-0000 20-23-210-0000 20-23-210-0000 20-23-210-0000 20-23-210-0000 20-23-210-0000 20-23-210-0000 20-23-210-0000 20-23-210-0000 20-23-210-0000 20-23-210-0000 20-23-210-0000 20-23-210-0000 20-23-210-0000 20-23-210-0000 20-23-410-0000 20-23-410-0000 20-23-410-0000 20-23-410-0000 20-23-410-0000 20-23-410-0000 20-23-20-0000 20-26-411-00000 20-26-411-00000 20-26-411-00000 20-26-411-00000 20-26-411-00000 20-26-411-00000 20-26-411-00000 20-26-411-00000 20-26-411-00000 20-26-411-00000 20-26-411-00000 20-26-411-00000 20-26-411-00000 20-26-411-00000 20-26-411-00000 20-26-411-00000 20-26-411-00000 20-26-411-00000 20-26-411-00000 20-26-411-00000 20-26-411-00000 20-26-411-00000 20-26-411-00000 20-26-411-00000 20-26-411-00000 20-26-411-00000 20-26-411-00000 20-26-411-00000 20-26-411-00000 20-26-411-00000 20-26-411-00000 | 5500 S UNIVERSITY AVE 1429 E 69TH ST 1525 E 66TH PL 1420 E MARQUETTE RD 7152 S ELLIS AVE 1449 E 69TH ST 1408 E 66TH PL 1410 E 69TH ST 1408 E 66TH PL 1410 E 69TH ST 1408 E 66TH PL 1410 E 71TH ST 1414 E MARQUETTE RD 1419 E 69TH ST 1414 E MARQUETTE RD 1419 E 69TH ST 1414 E MARQUETTE RD 1419 E 66TH PL 1700 S BLACKSTONE AVE 2212 E 71ST ST 1419 E 66TH PL 1700 S BLACKSTONE AVE 2212 E 71ST ST 1493 E 67TH ST 1405 E MARQUETTE RD 1916 E 73RD ST 1493 S DORCHESTER AVE 1405 E MARQUETTE RD 1405 E MARQUETTE RD 1405 E MARQUETTE RD 1406 E MARQUETTE RD 1401 E MARQUETTE RD 1402 E MARQUETTE RD 1403 E 66TH PL 1405 E MARQUETTE RD 1403 E 66TH PL 1406 E MARQUETTE RD 1403 E 66TH PL 1406 E 71ST ST 12000 E 71ST ST 1403 E SORCHESTER AVE 1404 E MARQUETTE RD 1403 E 50SCHESTER AVE 1404 E MARQUETTE RD 1405 S DORCHESTER AVE 1418 E RACKSTONE AVE 1521 E MARQUETTE RD 1408 S BACKSTONE AVE 1521 E MARQUETTE RD 1408 S BLACKSTONE AVE 1521 E MARQUETTE RD 1408 S BLACKSTONE AVE 1433 E 77TH ST 1501 S KIMBARK AVE 1671 S SOUTH CHICAGO AVE 1409 S BLACKSTONE AVE 1628 S STONY ISLAND AVE 1628 S STONY ISLAND AVE | Owned by City | PD 43 RT-4 RM-5 RM-5 RS-3 RT-4 RM-5 PD 984 B3-2 RS-3 RT-4 RM-5 RS-3 B1-3 RM-5 RT-4 RT-4 RS-3 RT-4 RT-4 RS-3 RM-5 RT-4 RT-4 RS-3 RM-5 RT-4 RT-4 RT-5 RM-5 RM-5 RT-4 RT-4 RT-5 RM-5 RM-5 RM-5 RT-4 RT-4 RT-5 RM-5 RM-5 RM-5 RM-5 RM-5 RM-5 RM-5 RM | 5 HYDE PARK 5 SOUTH SHORE 5 WOODLAWN 5 WOODLAWN 5 GREATER GRAND CROSSING 5 GREATER GRAND CROSSING 5 SOUTH SHORE 5 WOODLAWN 5 WOODLAWN 5 WOODLAWN 5 WOODLAWN 5 WOODLAWN 5 WOODLAWN 5 SOUTH SHORE 6 WOODLAWN 6 WOODLAWN 7 WOODLAWN 7 WOODLAWN 8 WOODLAWN 8 WOODLAWN 9 WOODLAWN 10 WOODLAWN | Verified Verified Verified Partially Verified Unverified | | 9/25/1996 - 4/17/1985 - 6/6/1972 - 11/10/1916 - 11/10/1916 - 5/21/1998 - 7/11/1979 - 3/20/2013 - 10/5/1999 - 8/14/1978 - 10/22/1996 - 8/13/2013 - 9/18/2001 - 9/18/2001 - 10/22/1979 - 6/19/2008 - |
| 20-15-104-008-0000 20-23-413-0114-0000 20-23-413-0114-0000 20-23-226-021-0000 20-26-102-039-0000 20-26-102-039-0000 20-23-214-003-0000 20-23-217-003-0000 20-23-217-003-0000 20-26-401-019-0000 20-26-401-019-0000 20-26-417-005-0000 20-23-220-017-0000 20-23-220-017-0000 20-23-227-034-0000 20-23-225-006-0000 20-23-225-006-0000 20-23-412-009-0000 20-23-412-009-0000 20-23-225-006-0000 20-23-220-010-0000 20-23-220-010-0000 20-23-220-010-0000 20-23-220-010-0000 20-23-220-010-0000 20-23-220-010-0000 20-23-220-010-0000 20-23-220-010-0000 20-23-220-010-0000 20-23-220-010-0000 20-23-220-010-0000 20-23-220-010-0000 20-23-220-010-0000 20-23-220-010-0000 20-23-220-010-0000 20-23-220-010-0000 20-23-220-010-0000 20-23-220-010-0000 20-23-220-010-0000 20-23-220-010-0000 20-24-12-019-0000 20-25-208-23-0000 20-26-121-015-0000 20-26-421-006-0000 20-26-421-006-0000 20-26-421-006-0000 20-26-421-001-0000 20-26-421-001-0000 20-26-421-001-0000 20-26-421-001-0000 20-26-421-001-0000 20-26-421-001-0000 20-26-421-001-0000 20-26-421-001-0000 20-26-421-001-0000 20-23-204-001-0000 20-23-204-001-0000 20-23-204-001-0000 20-23-204-001-0000 20-23-204-001-0000 20-23-204-001-0000 20-23-204-001-0000 20-23-204-001-0000 20-23-204-001-0000 20-23-204-001-0000 20-23-204-001-0000 20-23-204-001-0000 20-23-204-001-0000 20-23-204-001-0000 20-23-204-001-0000 20-23-204-001-0000 20-23-204-001-0000 20-23-204-001-0000 20-23-204-001-0000 20-23-204-001-0000 20-23-204-001-0000 20-23-204-001-0000 20-23-204-001-0000 20-23-204-001-0000 20-23-204-001-0000 20-23-204-001-0000 20-23-204-001-0000 20-23-204-001-0000 20-23-204-001-0000 20-23-204-001-0000 20-23-204-001-0000 20-23-204-001-0000 20-23-204-001-0000 20-23-204-001-0000 20-23-204-001-0000 20-23-204-001-0000 20-23-204-001-0000 20-23-204-001-0000 20-23-204-001-0000 20-23-204-001-0000 20-23-204-001-0000 20-23-204-001-0000 20-23-204-001-0000 20-23-204-001-0000 20-23-204-001-0000 20-23-204-001-0000 | 5500 S UNIVERSITY AVE 1429 E 69TH ST 1525 E 66TH PL 1420 E MARQUETTE RD 7152 S ELLIS AVE 1449 E 69TH ST 1408 E 69TH ST 1408 E 66TH PL 1410 E 75TH ST 1439 E 77TH ST 1439 E 66TH PL 7700 S BLACKSTONE AVE 2212 E 71ST ST 1439 E 73RD ST 6939 S DORCHESTER AVE 6933 S DORCHESTER AVE 7105 S WOODLAWN AVE 1450 E MARQUETTE RD 1405 E MARQUETTE RD 1404 E MARQUETTE RD 1403 E 66TH PL 6736 S DORCHESTER AVE 1404 E MARQUETTE RD 1403 E 66TH PL 6736 S DORCHESTER AVE 1408 E 71ST ST 2200 E | Owned by City | PD 43 RT-4 RM-5 RM-5 RS-3 RT-4 RM-5 RS-3 RT-4 RM-5 RS-3 RT-4 RM-5 RT-4 RM-5 RS-3 RM-5 RT-4 RT-4 RT-4 RT-4 RT-5 RT-4 RT-4 RT-4 RT-5 RT-4 RT-4 RT-7 RT-4 RT-8 RT-8 RT-9 RT-1 RT-1 RT-1 RT-1 RT-1 RT-1 RT-1 RT-1 | 5 HYDE PARK 5 SOUTH SHORE 5 WOODLAWN 5 WOODLAWN 5 GREATER GRAND CROSSING 5 GREATER GRAND CROSSING 5 SOUTH SHORE 5 WOODLAWN 5 SOUTH SHORE 5 WOODLAWN 6 WOODLAWN 7 SOUTH SHORE 7 SOUTH SHORE 8 SOUTH SHORE 9 SOUTH SHORE 9 SOUTH SHORE 10 SOUTH SHORE | Verified Verified Verified Partially Verified Unverified Verified Unverified Verified Verified Verified Verified Verified Verified Unverified Unverified Unverified Verified Verified Verified Verified Verified Verified Verified Verified | | 9/25/1996 - 4/17/1985 - 6/6/1972 |
| 20-15-104-008-0000 20-23-413-0114-0000 20-23-126-021-0000 20-23-226-021-0000 20-23-220-018-0000 20-26-102-039-0000 20-23-214-003-0000 20-23-414-003-0000 20-23-217-003-0000 20-26-401-019-0000 20-23-2100-0000 20-23-117-016-0000 20-23-117-016-0000 20-23-117-016-0000 20-23-117-016-0000 20-23-117-016-0000 20-23-117-016-0000 20-23-117-016-0000 20-23-117-016-0000 20-23-117-016-0000 20-23-117-016-0000 20-23-117-016-0000 20-23-117-016-0000 20-23-116-010000 20-23-116-010000 20-23-116-013-0000 20-23-116-013-0000 20-23-116-013-0000 20-23-122-006-0000 20-23-122-006-0000 20-23-122-006-0000 20-23-122-006-0000 20-23-122-006-0000 20-23-122-006-0000 20-23-122-006-0000 20-23-122-006-0000 20-23-121-010-0000 20-23-121-010-0000 20-23-121-010-0000 20-23-121-010-0000 20-23-121-010-0000 20-23-121-010-0000 20-23-121-010-0000 20-23-121-010-0000 20-23-121-010-0000 20-23-121-010-0000 20-23-121-010-0000 20-23-121-010-0000 20-23-121-010-0000 20-23-121-010-0000 20-23-121-010-0000 20-23-121-010-0000 20-23-120-010-0000 20-23-120-010-0000 20-23-120-010-0000 20-23-120-010-0000 20-23-120-010-0000 20-23-120-010-0000 20-23-120-010-0000 20-23-120-010-0000 20-23-120-010-0000 20-23-120-010-0000 20-23-120-010-0000 20-23-120-010-0000 20-23-120-010-0000 20-23-120-010-0000 20-23-120-010-0000 20-23-120-010-0000 20-23-120-010-0000 20-23-120-010-0000 20-23-120-010-0000 20-23-120-010-0000 20-23-120-010-0000 20-23-120-010-0000 20-23-120-010-0000 20-23-120-010-0000 20-23-120-010-0000 20-23-120-010-0000 20-23-120-010-0000 20-23-120-010-0000 20-23-120-010-0000 20-23-120-010-0000 20-23-120-010-0000 20-23-120-010-0000 20-23-120-010-0000 20-23-120-010-0000 20-23-120-010-0000 20-23-120-010-0000 20-23-120-010-0000 20-23-120-010-0000 20-23-120-010-0000 20-23-120-010-0000 20-23-120-010-0000 20-23-120-010-0000 20-23-120-010-0000 20-23-120-010-0000 20-23-120-010-0000 20-23-120-010-0000 20-23-120-010-0000 20-23-120-010-0000 20-23-120-010-0000 20-23-120-010-0000 20-23-120-010-0000 20-23-120-010-0000 20-23-120-010-0000 20-23-120-010-0000 20-23-120-010-0000 20-23-120-010-0000 | 5500 S UNIVERSITY AVE 1429 E 69TH ST 1525 E 66TH PL 1420 E MARQUETTE RD 7152 S ELLIS AVE 1449 E 69TH ST 1449 E 69TH ST 1449 E 69TH ST 1449 E 69TH ST 1430 E 75TH ST 1353 E 75TH ST 1353 E 75TH ST 1414 E MARQUETTE RD 6541 S GREENWOOD AVE 1419 E 66TH PL 7700 S BLACKSTONE AVE 2212 E 71ST ST 1916 E 73RD ST 6939 S DORCHESTER AVE 6933 S DORCHESTER AVE 7105 S WOODLAWN AVE 1450 E MARQUETTE RD 1401 E MARQUETTE RD 1402 E MARQUETTE RD 1403 E 67TH PL 7700 S BLACKSTONE AVE 2715 S WOODLAWN AVE 1450 E MARQUETTE RD 1401 E MARQUETTE RD 1402 E MARQUETTE RD 1403 E FORCHESTER AVE 7105 S WOODLAWN AVE 1404 E MARQUETTE RD 1404 E MARQUETTE RD 1404 E MARQUETTE RD 1403 E F1ST ST 2200 E 71ST ST 2200 E 71ST ST 239 S GREENWOOD AVE 1441 E 77TH ST 16935 S DORCHESTER AVE 7349 S GREENWOOD AVE 1441 E 77TH ST 16935 S DORCHESTER AVE 1521 E MARQUETTE RD 1431 E 77TH ST 16935 S DORCHESTER AVE 1431 E SHACKSTONE AVE 1532 I E MARQUETTE RD 1433 E 77TH ST 7611 S SOUTH CHICAGO AVE 1433 E 77TH ST 7613 S SOUTH CHICAGO AVE 1433 E 77TH ST 7613 S SOUTH CHICAGO AVE 16405 S BLACKSTONE AVE 16828 S STONY ISLAND AVE 16935 S DORCHESTER AVE 2445 S GREENWOOD AVE | Owned by City | PD 43 RT-4 RM-5 RM-5 RS-3 RT-4 RM-5 PD 984 B3-2 RS-3 RM-5 RT-4 RM-5 RS-3 B1-3 RM-5 RT-4 RT-4 RS-3 RM-5 RT-4 RT-4 RS-3 RM-5 RT-4 RT-4 RT-4 RS-3 RM-5 RT-4 RT-4 RT-5 RM-5 RM-5 RM-5 RM-5 RM-5 RM-5 RM-5 RM | 5 HYDE PARK 5 SOUTH SHORE 5 WOODLAWN 5 WOODLAWN 5 GREATER GRAND CROSSING 5 SOUTH SHORE 5 WOODLAWN 5 SOUTH SHORE 5 WOODLAWN 5 SOUTH SHORE 5 SOU | Verified Verified Verified Verified Unverified Verified Verified Verified Verified Unverified Unverified Unverified Unverified Unverified Verified Verified Unverified | | 9/25/1996 - 4/17/1985 - 6/6/1972 - 11/10/1916 - 11/10/1916 - 5/21/1998 - 7/11/1979 - 3/20/2013 - 10/5/1999 - 8/14/1978 - 10/22/1996 - 8/13/2013 - |
| 20-15-104-008-0000 20-23-413-0114-0000 20-23-1226-021-0000 20-23-220-018-0000 20-26-102-039-0000 20-26-102-039-0000 20-23-214-003-0000 20-23-217-03-0000 20-23-217-03-0000 20-26-401-019-0000 20-26-401-019-0000 20-23-210-017-0000 20-23-217-016-0000 20-23-217-016-0000 20-23-217-016-0000 20-23-217-016-0000 20-23-117-016-0000 20-23-117-016-0000 20-23-117-016-0000 20-23-117-016-0000 20-23-117-016-0000 20-23-117-016-0000 20-23-121-0000 20-23-121-00000 20-23-121-0000 20-23-121-0000 20-23-121-0000 20-23-121-0000 20-23-121-0000 20-23-121-0000 20-23-121-0000 20-23-121-0000 20-23-121-0000 20-23-121-0000 20-23-121-0000 20-23-121-0000 20-23-121-0000 20-23-121-0000 20-23-121-0000 20-23-121-0000 20-23-121-0000 20-23-121-0000 20-23-121-0000 20-23-121-0000 20-23-121-0000 20-23-121-0000 20-23-121-0000 20-23-121-0000 20-23-121-0000 20-23-121-0000 20-23-121-0000 20-23-121-0000 20-23-121-0000 20-23-121-0000 20-23-121-0000 20-23-121-0000 20-23-121-0000 20-23-121-00000 20-23-121-0000 20-23-121-00000 20-23-121-00000 20-23-121-00000 20-23-121-00000 20-23-121-00000 20-23-121-00000 20-23-121-000000 20-23-121-00000 20-23-121-00000 20-23-121-00000 20-23-121-000000 20-23-121-00000 20-23-121-00000 20-23-121-00000 20-23-121-00000 20-23-121-00000 20-23-121-00000 20-23-121-00000 20-23-121-00000 20-23-121-00000 20-23-121-000000 20-23-121-000000 20-23-121-000000 20-23-121-000000 20-23-121-000000 20-23-121-000000 20-23-121-000000 20-23-121-000000 20-23-121-0000000 20-23-121-0000000 20-23-121-000000000000000000000000000000 | 5500 S UNIVERSITY AVE 1429 E 69TH ST 1525 E 66TH PL 1420 E MARQUETTE RD 7152 S ELLIS AVE 1449 E 69TH ST 1408 E 66TH PL 1410 E 69TH ST 1408 E 66TH PL 1410 E 69TH ST 1408 E 66TH PL 1310 E 75TH ST 1431 E 77TH ST 1414 E MARQUETTE RD 6541 S GREENWOOD AVE 1439 E 77TH ST 1414 E MARQUETTE RD 1916 E 73RD ST 6939 S DORCHESTER AVE 1933 S DORCHESTER AVE 1450 E MARQUETTE RD 1916 E 73RD ST 6939 S DORCHESTER AVE 1450 E MARQUETTE RD 1405 E MARQUETTE RD 1405 E MARQUETTE RD 1405 E MARQUETTE RD 1406 E MARQUETTE RD 1407 E MARQUETTE RD 1408 E 50REVEL AVE 1440 E MARQUETTE RD 1408 E 66TH PL 6736 S DORCHESTER AVE 1408 E MARQUETTE RD 1408 E 66TH PL 6736 S DORCHESTER AVE 1408 E 71ST ST 12000 E 71ST ST 12001 E 71ST ST 12003 S DORCHESTER AVE 1441 E 77TH ST 16935 S DORCHESTER AVE 1451 S BLACKSTONE AVE 1521 E MARQUETTE RD 1778 S BLACKSTONE AVE 1433 E 77TH ST 16935 S DORCHESTER AVE 1433 E 77TH ST 15015 S KIMBARK AVE 1671 S SOUTH CHICAGO AVE 1649 S BLACKSTONE AVE 1648 S S GREENWOOD AVE 1648 S S STONY ISLAND AVE 16828 S STONY ISLAND AVE 16828 S STONY ISLAND AVE 1643 S PASTON AVE 1443 E 77TH ST | Owned by City | PD 43 RT-4 RM-5 RM-5 RS-3 RT-4 RM-5 PD 984 B3-2 RS-3 RM-5 RT-4 RM-5 RS-3 B1-3 RM-5 RT-4 RT-4 RT-4 RS-3 RM-5 RT-4 RT-4 RT-4 RS-3 RM-5 RT-4 RT-4 RT-4 RS-3 RM-5 RM-5 RM-5 RM-5 RM-5 RM-5 RM-5 RM-5 | 5 HYDE PARK 5 SOUTH SHORE 5 WOODLAWN 5 WOODLAWN 5 GREATER GRAND CROSSING 5 GREATER GRAND CROSSING 5 SOUTH SHORE 5 WOODLAWN 5 SOUTH SHORE 5 SOUTH SHORE 5 WOODLAWN 5 WOODLAWN 5 WOODLAWN 5 SOUTH SHORE 6 SOUTH SHORE 7 WOODLAWN 7 WOODLAWN 8 WOODLAWN 8 WOODLAWN 9 WOODLAWN 9 WOODLAWN 10 WOO | Verified Verified Verified Verified Unverified Verified Verified Verified Verified Verified Unverified Unverified Unverified Unverified Unverified Unverified Unverified Verified Verified Verified Unverified Unverified Unverified Unverified Unverified Unverified Unverified Unverified Unverified Verified Verified Verified | | 9/25/1996 - 4/17/1985 - 6/6/1972 - 11/10/1916 - 11/10/1916 - 5/21/1998 - 7/11/1979 - 3/20/2013 - 10/5/1999 - 8/14/1978 - 10/22/1996 - 8/13/2013 - 9/18/2001 - 9/18/2001 - 10/22/1979 - 6/19/2008 - |
| 20-15-104-008-0000 20-23-413-0114-0000 20-23-126-021-0000 20-23-226-021-0000 20-23-220-018-0000 20-26-102-039-0000 20-23-214-003-0000 20-23-414-003-0000 20-23-217-003-0000 20-26-401-019-0000 20-23-2100-0000 20-23-117-016-0000 20-23-117-016-0000 20-23-117-016-0000 20-23-117-016-0000 20-23-117-016-0000 20-23-117-016-0000 20-23-117-016-0000 20-23-117-016-0000 20-23-117-016-0000 20-23-117-016-0000 20-23-117-016-0000 20-23-117-016-0000 20-23-116-010000 20-23-116-010000 20-23-116-013-0000 20-23-116-013-0000 20-23-116-013-0000 20-23-122-006-0000 20-23-122-006-0000 20-23-122-006-0000 20-23-122-006-0000 20-23-122-006-0000 20-23-122-006-0000 20-23-122-006-0000 20-23-122-006-0000 20-23-121-010-0000 20-23-121-010-0000 20-23-121-010-0000 20-23-121-010-0000 20-23-121-010-0000 20-23-121-010-0000 20-23-121-010-0000 20-23-121-010-0000 20-23-121-010-0000 20-23-121-010-0000 20-23-121-010-0000 20-23-121-010-0000 20-23-121-010-0000 20-23-121-010-0000 20-23-121-010-0000 20-23-120-010-0000 20-23-120-010-0000 20-23-120-010-0000 20-23-120-010-0000 20-23-120-010-0000 20-23-120-010-0000 20-23-120-010-0000 20-23-120-010-0000 20-23-120-010-0000 20-23-120-010-0000 20-23-120-010-0000 20-23-120-010-0000 20-23-120-010-0000 20-23-120-010-0000 20-23-120-010-0000 20-23-120-010-0000 20-23-120-010-0000 20-23-120-010-0000 20-23-120-010-0000 20-23-120-010-0000 20-23-120-010-0000 20-23-120-010-0000 20-23-120-010-0000 20-23-120-010-0000 20-23-120-010-0000 20-23-120-010-0000 20-23-120-010-0000 20-23-120-010-0000 20-23-120-010-0000 20-23-120-010-0000 20-23-120-010-0000 20-23-120-010-0000 20-23-120-010-0000 20-23-120-010-0000 20-23-120-010-0000 20-23-120-010-0000 20-23-120-010-0000 20-23-120-010-0000 20-23-120-010-0000 20-23-120-010-0000 20-23-120-010-0000 20-23-120-010-0000 20-23-120-010-0000 20-23-120-010-0000 20-23-120-010-0000 20-23-120-010-0000 20-23-120-010-0000 20-23-120-010-0000 20-23-120-010-0000 20-23-120-010-0000 20-23-120-010-0000 20-23-120-010-0000 20-23-120-010-0000 20-23-120-010-0000 20-23-120-010-0000 20-23-120-010-0000 20-23-120-010-0000 | 5500 S UNIVERSITY AVE 1429 E 69TH ST 1525 E 66TH PL 1420 E MARQUETTE RD 7152 S ELLIS AVE 1449 E 69TH ST 1449 E 69TH ST 1449 E 69TH ST 1449 E 69TH ST 1430 E 75TH ST 1353 E 75TH ST 1353 E 75TH ST 1414 E MARQUETTE RD 6541 S GREENWOOD AVE 1419 E 66TH PL 7700 S BLACKSTONE AVE 2212 E 71ST ST 1916 E 73RD ST 6939 S DORCHESTER AVE 6933 S DORCHESTER AVE 7105 S WOODLAWN AVE 1450 E MARQUETTE RD 1401 E MARQUETTE RD 1402 E MARQUETTE RD 1403 E 67TH PL 7700 S BLACKSTONE AVE 2715 S WOODLAWN AVE 1450 E MARQUETTE RD 1401 E MARQUETTE RD 1402 E MARQUETTE RD 1403 E FORCHESTER AVE 7105 S WOODLAWN AVE 1404 E MARQUETTE RD 1404 E MARQUETTE RD 1404 E MARQUETTE RD 1403 E F1ST ST 2200 E 71ST ST 2200 E 71ST ST 239 S GREENWOOD AVE 1441 E 77TH ST 16935 S DORCHESTER AVE 7349 S GREENWOOD AVE 1441 E 77TH ST 16935 S DORCHESTER AVE 1521 E MARQUETTE RD 1431 E 77TH ST 16935 S DORCHESTER AVE 1431 E SHACKSTONE AVE 1532 I E MARQUETTE RD 1433 E 77TH ST 7611 S SOUTH CHICAGO AVE 1433 E 77TH ST 7613 S SOUTH CHICAGO AVE 1433 E 77TH ST 7613 S SOUTH CHICAGO AVE 16405 S BLACKSTONE AVE 16828 S STONY ISLAND AVE 16935 S DORCHESTER AVE 2445 S GREENWOOD AVE | Owned by City | PD 43 RT-4 RM-5 RM-5 RS-3 RT-4 RM-5 PD 984 B3-2 RS-3 RM-5 RT-4 RM-5 RS-3 B1-3 RM-5 RT-4 RT-4 RS-3 RM-5 RT-4 RT-4 RS-3 RM-5 RT-4 RT-4 RT-4 RS-3 RM-5 RT-4 RT-4 RT-5 RM-5 RM-5 RM-5 RM-5 RM-5 RM-5 RM-5 RM | 5 HYDE PARK 5 SOUTH SHORE 5 WOODLAWN 5 WOODLAWN 5 GREATER GRAND CROSSING 5 SOUTH SHORE 5 WOODLAWN 5 SOUTH SHORE 5 WOODLAWN 5 SOUTH SHORE 5 SOU | Verified Verified Verified Verified Unverified Verified Verified Verified Verified Unverified Unverified Unverified Unverified Unverified Verified Verified Unverified | | 9/25/1996 - 4/17/1985 - 6/6/1972 - 11/10/1916 - 11/10/1916 - 5/21/1998 - 7/11/1979 - 3/20/2013 - 10/5/1999 - 8/14/1978 - 10/22/1996 - 8/13/2013 - 9/18/2001 - 9/18/2001 - 10/22/1979 - 6/19/2008 - |

| 20.25.200.040.0000 | 4220 F 72ND CT | Ownered how City | | DC 2 | E CREATER CRAND CROSSING | Unverified | |
|------------------------------------------|-----------------------------------------------|--------------------------------|---|--------------|------------------------------------------------------|------------------------------------------|--------------|
| 20-26-208-010-0000 20-26-216-001-0000 | 1229 E 72ND ST 7343 S WOODLAWN AVE | Owned by City Owned by City | - | RS-3 M1-2 | 5 GREATER GRAND CROSSING 5 GREATER GRAND CROSSING | Unverified | - |
| 20-23-415-001-0000 | 1501 E 69TH ST | Owned by City | - | RT-4 | 5 SOUTH SHORE | Unverified | |
| 20-23-225-018-0000 | 1448 E 66TH PL | Owned by City | - | RM-5 | 5 WOODLAWN | Unverified | - |
| 20-23-217-018-0000 | 6402 S STONY ISLAND AVE | Owned by City | - | B3-5 | 5 WOODLAWN | Verified | 7/29/1999 - |
| 20-26-104-024-0000 | 7106 S GREENWOOD AVE | Owned by City | - | RS-3 | 5 GREATER GRAND CROSSING | Unverified | |
| 20-26-104-022-0000 | 7157 S DOBSON AVE | Owned by City | - | RS-3 | 5 GREATER GRAND CROSSING | Unverified | - |
| 20-11-329-017-0000 | 5459 S ELLIS AVE | Owned by City | - | RT-4 | 5 HYDE PARK | Unverified | - |
| 20-23-411-018-0000 | 6943 S KIMBARK AVE | Owned by City | - | RS-3 | 5 GREATER GRAND CROSSING | Partially Verified | - |
| 20-23-219-011-0000 | 1549 E 65TH ST | Owned by City | - | B3-5 | 5 WOODLAWN | Partially Verified | - |
| 20-26-414-009-0000 | 7617 S DANTE AVE | Owned by City | - | RS-3 | 5 SOUTH SHORE | Unverified | - |
| 20-23-226-014-0000 | 1512 E 66TH PL | Owned by City | - | RM-5 | 5 WOODLAWN | Partially Verified | - |
| 20-26-412-008-0000 | 7647 S SOUTH CHICAGO AVE | Owned by City | - | C1-2 | 5 SOUTH SHORE | Unverified | - |
| 20-23-226-016-0000 20-23-412-025-0000 | 1516 E 66TH PL 6953 S DORCHESTER AVE | Owned by City Owned by City | - | RM-5 RT-4 | 5 WOODLAWN 5 SOUTH SHORE | Partially Verified Partially Verified | - |
| 20-24-325-039-0000 | 7047 S EAST END AVE | Owned by City | | B3-2 | 5 SOUTH SHORE | Partially Verified | |
| 20-24-323-039-0000 | 7119 S UNIVERSITY AVE | Owned by City | | RS-3 | 5 GREATER GRAND CROSSING | Unverified | |
| 20-23-420-004-0000 | 7008 S KIMBARK AVE | Owned by City | _ | RS-3 | 5 GREATER GRAND CROSSING | Partially Verified | _ |
| 20-26-423-013-0000 | 7760 S STONY ISLAND AVE | Owned by City | _ | C2-2 | 5 SOUTH SHORE | Partially Verified | _ |
| 20-23-225-007-0000 | 1426 E MARQUETTE RD | Owned by City | - | RM-5 | 5 WOODLAWN | Partially Verified | _ |
| 20-23-411-021-0000 | 6949 S KIMBARK AVE | Owned by City | - | RS-3 | 5 GREATER GRAND CROSSING | Partially Verified | _ |
| 20-26-413-029-0000 | 7656 S DANTE AVE | Owned by City | - | RS-3 | 5 SOUTH SHORE | Unverified | |
| 20-26-216-002-0000 | 7329 S WOODLAWN AVE | Owned by City | - | M1-2 | 5 GREATER GRAND CROSSING | Unverified | - |
| 20-23-412-027-0000 | 6746 S DORCHESTER AVE | Owned by City | - | RT-4 | 5 SOUTH SHORE | Partially Verified | - |
| 20-23-121-022-0000 | 6602 S DREXEL AVE | Owned by City | - | RT-4 | 5 WOODLAWN | Partially Verified | - |
| 20-26-122-025-0000 | 7306 S WOODLAWN AVE | Owned by City | - | RS-3 | 5 GREATER GRAND CROSSING | Unverified | - |
| 20-23-412-028-0000 | 6748 S DORCHESTER AVE | Owned by City | - | RT-4 | 5 SOUTH SHORE | Partially Verified | - |
| 20-26-122-034-0000 | 7332 S WOODLAWN AVE | Owned by City | - | RS-3 | 5 GREATER GRAND CROSSING | Partially Verified | - |
| 20-26-414-031-0000 | 7630 S BLACKSTONE AVE | Owned by City | - | RS-3 | 5 SOUTH SHORE | Unverified | - |
| 20-23-225-011-0000 | 1422 E 66TH PL 1509 E 67TH PL | Owned by City | - | RM-5 | 5 WOODLAWN | Unverified | - |
| 20-23-405-002-0000 20-26-208-002-0000 | 1205 E 72ND ST | Owned by City Owned by City | - | RM-5 RS-3 | 5 SOUTH SHORE 5 GREATER GRAND CROSSING | Partially Verified Unverified | - |
| 20-26-412-007-0000 | 7643 S SOUTH CHICAGO AVE | Owned by City | - | C1-2 | 5 SOUTH SHORE | Unverified | - |
| 20-26-414-027-0000 | 7616 S BLACKSTONE AVE | Owned by City | - | RS-3 | 5 SOUTH SHORE | Unverified | |
| 20-26-122-027-0000 | 7310 S WOODLAWN AVE | Owned by City | _ | RS-3 | 5 GREATER GRAND CROSSING | Unverified | |
| 20-26-413-027-0000 | 7650 S DANTE AVE | Owned by City | _ | RS-3 | 5 SOUTH SHORE | Partially Verified | _ |
| 20-26-414-025-0000 | 1442 E 77TH ST | Owned by City | - | RS-3 | 5 SOUTH SHORE | Partially Verified | - |
| 20-23-411-017-0000 | 6941 S KIMBARK AVE | Owned by City | - | RS-3 | 5 GREATER GRAND CROSSING | Partially Verified | _ |
| 20-26-101-029-0000 | 7138 S INGLESIDE AVE | Owned by City | - | RS-3 | 5 GREATER GRAND CROSSING | Unverified | - |
| 20-23-409-042-0000 | 7052 S WOODLAWN AVE | Owned by City | - | RS-3 | 5 GREATER GRAND CROSSING | Unverified | |
| 20-25-109-005-0000 | 7121 S EUCLID AVE | Owned by City | - | RT-4 | 5 SOUTH SHORE | Partially Verified | |
| 20-26-200-009-0000 | 1223 E 71ST ST | Owned by City | - | RS-3 | 5 GREATER GRAND CROSSING | Unverified | - |
| 20-23-226-018-0000 | 1518 E 66TH PL | Owned by City | - | RM-5 | 5 WOODLAWN | Partially Verified | - |
| 20-25-122-008-0000 | 1953 E 72ND PL | Owned by City | - | RT-4 | 5 SOUTH SHORE | Partially Verified | - |
| 20-23-419-031-0000 | 7044 S KIMBARK AVE | Owned by City | - | RS-3 | 5 GREATER GRAND CROSSING | Partially Verified | - |
| 20-23-412-029-0000 | 6748 S DORCHESTER AVE | Owned by City | - | RT-4 | 5 SOUTH SHORE | Partially Verified | - |
| 20-23-226-015-0000 | 1514 E 66TH PL | Owned by City | - | RM-5 | 5 WOODLAWN | Partially Verified | - |
| 20-23-423-025-0000 | 7020 S HARPER AVE | Owned by City | - | RT-4 | 5 SOUTH SHORE | Unverified | - |
| 20-21-130-016-0000 | 426 W MARQUETTE RD | Owned by City | - | RT-4 RS-3 | 6 ENGLEWOOD | Unverified | - |
| 20-20-231-014-0000 20-20-231-013-0000 | 6639 S GREEN ST 6637 S GREEN ST | Owned by City Owned by City | - | RS-3 | 6 ENGLEWOOD 6 ENGLEWOOD | Unverified Unverified | - |
| 20-21-128-003-0000 | 6639 S PARNELL AVE | Owned by City | | RT-4 | 6 ENGLEWOOD | Unverified | |
| 20-21-128-003-0000 | 6625 S UNION AVE | Owned by City | - | RT-4 | 6 ENGLEWOOD | Unverified | |
| 20-21-125-015-0000 | 6602 S LOWE AVE | Owned by City | _ | RT-4 | 6 ENGLEWOOD | Unverified | |
| 20-20-221-018-0000 | 6543 S SANGAMON ST | Owned by City | _ | RS-3 | 6 ENGLEWOOD | Unverified | _ |
| 20-20-220-004-0000 | 6509 S MORGAN ST | Owned by City | - | RS-3 | 6 ENGLEWOOD | Unverified | _ |
| 20-21-420-028-0000 | 318 W 71ST ST | Owned by City | - | RT-4 | 6 GREATER GRAND CROSSING | Verified | 5/14/2002 - |
| 20-20-413-023-0000 | 914 W 69TH ST | Owned by City | - | RS-3 | 6 ENGLEWOOD | Unverified | |
| 20-21-126-035-0000 | 6652 S PARNELL AVE | Owned by City | - | RT-4 | 6 ENGLEWOOD | Partially Verified | |
| 20-21-127-036-0000 | 6640 S NORMAL BLVD | Owned by City | - | RT-4 | 6 ENGLEWOOD | Partially Verified | |
| 20-21-125-014-0000 | 6600 S LOWE AVE | Owned by City | - | RT-4 | 6 ENGLEWOOD | Partially Verified | - |
| 20-28-106-001-0000 | 7101 S NORMAL BLVD | Owned by City | - | RT-4 | 6 ENGLEWOOD | Verified | 2/22/1996 - |
| 20-22-306-041-0000 | 30 E 69TH ST | Owned by City | - | RS-3 | 6 GREATER GRAND CROSSING | Verified | 5/14/1976 - |
| 20-29-207-005-0000 | 821 W 71ST ST | Owned by City | - | B1-2 | 6 ENGLEWOOD | Unverified | - |
| 20-28-218-005-0000 | 7317 S PRINCETON AVE | Owned by City | - | RT-4 | 6 GREATER GRAND CROSSING | Unverified | - |
| 20-28-218-028-0000 | 7354 S YALE AVE | Owned by City | - | RT-4 | 6 GREATER GRAND CROSSING | Unverified | - |
| 20-27-214-002-0000 | 7203 S LANGLEY AVE | Owned by City | - | RS-3 | 6 GREATER GRAND CROSSING | Unverified | - |
| 20-28-208-022-0000 20-28-209-009-0000 | 7226 S HARVARD AVE 7233 S HARVARD AVE | Owned by City Owned by City | - | RT-4 RM-5 | 6 GREATER GRAND CROSSING 6 GREATER GRAND CROSSING | Unverified Unverified | - |
| 20-28-209-025-0000 | 7250 S PRINCETON AVE | Owned by City | | RT-4 | 6 GREATER GRAND CROSSING | Unverified | |
| 20-28-211-020-0000 | 7224 S WENTWORTH AVE | Owned by City | | C1-2 | 6 GREATER GRAND CROSSING | Unverified | |
| 20-21-324-027-0000 | 7020 S WALLACE ST | Owned by City | - | RS-3 | 6 ENGLEWOOD | Unverified | - |
| 20-20-320-034-0000 | 6934 S ADA ST | Owned by City | - | RS-3 | 6 WEST ENGLEWOOD | Unverified | - |
| 20-20-321-034-0000 | 6928 S THROOP ST | Owned by City | - | RS-3 | 6 WEST ENGLEWOOD | Unverified | |
| 20-21-308-019-0000 | 6814 S LOWE AVE | Owned by City | - | RT-4 | 6 ENGLEWOOD | Unverified | |
| 20-20-329-018-0000 | 1324 W 71ST ST | Owned by City | - | RS-3 | 6 WEST ENGLEWOOD | Unverified | - |
| 20-21-400-002-0000 | 6705 S STEWART AVE | Owned by City | - | RT-4 | 6 ENGLEWOOD | Unverified | - |
| 20-21-301-016-0000 | 6755 S EMERALD AVE | Owned by City | - | RT-4 | 6 ENGLEWOOD | Unverified | - |
| 20-20-406-025-0000 | 6708 S GREEN ST | Owned by City | - | RS-3 | 6 ENGLEWOOD | Unverified | - |
| 20-20-406-043-0000 | 6725 S PEORIA ST | Owned by City | - | RS-3 | 6 ENGLEWOOD | Unverified | - |
| 20-20-411-020-0000 | 6851 S CARPENTER ST | Owned by City | - | RS-3 | 6 ENGLEWOOD | Unverified | - |
| 20-21-304-011-0000 | 6745 S PARNELL AVE | Owned by City | - | RT-4 | 6 ENGLEWOOD | Unverified | - |
| 20-21-420-032-0000 | 7036 S PRINCETON AVE | Owned by City | - | RT-4 | 6 GREATER GRAND CROSSING | Unverified | - |
| 20-20-414-002-0000 | 6805 S PEORIA ST | Owned by City | - | RS-3 | 6 ENGLEWOOD | Unverified | - |
| 20-22-414-022-0000 20-27-215-034-0000 | 6910 S VERNON AVE 7246 S COTTAGE GROVE AVE | Owned by City Owned by City | - | B3-1 C1-2 | 6 GREATER GRAND CROSSING 6 GREATER GRAND CROSSING | Unverified Unverified | - |
| 20-27-215-034-0000 | 7014 S VINCENNES AVE | Owned by City | - | B1-1 | 6 GREATER GRAND CROSSING | Unverified | - - |
| 20-27-404-001-0000 | 601 E 75TH ST | Owned by City | _ | B1-1 | 6 GREATER GRAND CROSSING | Unverified | - |
| 20-20-419-008-0000 | 1009 W 69TH ST | Owned by City | - | RS-3 | 6 ENGLEWOOD | Unverified | - |
| 20-20-423-019-0000 | 6914 S HALSTED ST | Owned by City | - | C1-2 | 6 ENGLEWOOD | Unverified | - |
| 20-28-100-011-0000 | 7135 S HALSTED ST | Owned by City | - | B1-2 | 6 ENGLEWOOD | Unverified | - |
| 20-28-102-033-0000 | 7150 S LOWE AVE | Owned by City | - | RT-4 | 6 ENGLEWOOD | Verified | 3/4/2004 - |
| 20-28-107-032-0000 | 7140 S STEWART AVE | Owned by City | - | RT-4 | 6 ENGLEWOOD | Unverified | - |
| 20-28-107-034-0000 | 400 W 72ND ST | Owned by City | - | B3-2 | 6 ENGLEWOOD | Unverified | - |
| 20-27-203-025-0000 | 7114 S ST LAWRENCE AVE | Owned by City | - | RS-3 | 6 GREATER GRAND CROSSING | Verified | 3/26/2001 - |
| 20-21-124-013-0000 | 715 W 66TH PL | Owned by City | - | RT-4 | 6 ENGLEWOOD | Partially Verified | - |
| 20-21-123-017-0000 | 722 W 66TH PL | Owned by City | - | RT-4 | 6 ENGLEWOOD | Verified | 11/9/2012 - |
| 20-28-107-001-0000 | 7101 S EGGLESTON AVE | Owned by City | - | RT-4 | 6 ENGLEWOOD | Verified | 10/9/1998 - |
| 20-27-205-015-0000 | 7149 S CHAMPLAIN AVE | Owned by City | - | RS-3 | 6 GREATER GRAND CROSSING | Verified | 4/4/2000 - |
| 20-21-128-004-0000 20-20-227-023-0000 | 6641 S PARNELL AVE 6612 S MORGAN ST | Owned by City Owned by City | - | RT-4 RS-3 | 6 ENGLEWOOD 6 ENGLEWOOD | Partially Verified Verified | 11/28/2017 - |
| | 5 | 5 miles by City | | | 5 2.1022.1000 | · c····cu | 11/20/2017 - |

| 20-29-201-034-0000 20-28-219-008-0000 20-28-226-051-0000 | | | | | | | |
|------------------------------------------------------------------------------------------------------------------------------------------------------------------------------------------------------------------------------------------------------------------------------------------------------------------------------------------------------------------------------------------------------------------------------------------------------------------------------------------------------------------------------------------------------------------------------------------------------------------------------------------------------------------------------------------------------------------------------------------------------------------------------------------------------------------------------------------------------------------------------------------------------------------------------------------------------------------------------------------------------------------------------------------------------------------------------------------------------------------------------------------------------------------------------------------------------------------------------------------------------------------|--------------------------------------------------------------------------------------------------------------------------------------------------------------------------------------------------------------------------------------------------------------------------------------------------------------------------------------------------------------------------------------------------------------------------------------------------------------------------------------------------------------------------------------------------------------------------------------------------------------------------------------------------------------------------------------------------------------------------------------------------------------------------------------------------------------------------------------------------------------------------------------------------------------------------------------------------------------------------------|-----------------------------------------------------------------------------------------------------------------------------------------------------------------------------------------------------------------------------------------------------------------------------------------------------------------------------------------------------------------------------------------------------------------------------------------------------------------------------------------------------------------------------------------------------------------------------------------------------------------------------------------------------------------------------------------------------------------------------------------------------------------------------------------------------------------------------------------------------------------------------------------------------------------------------------------------------------------------------------------------------------------------------------------------------------------------------------------------------------------------|-----------------------|------------------------------------------------------------------------------------------------------------------------------------------------------------------------|-----------------------------------------------------------------------------------------------------------------------------------------------------------------------------------------------------------------------------------------------------------------------------------------------------------------------------------------------------------------------------------------------------------------------------------------------------------------------------------------------------------------------------------------------------------------------------------------------------------------------------------------------------------------------------------------------------------------------------------------------------------------------------------------------------------------------------------------------------------------------------------------------------------------------------------------------------------------------------------------------------------------------------------------------------------------------------------------------------------------------------------------------------------------------------------------|----------------------------------------------------------------------------------------------------------------------------------------------------------------------------------------------------------------------------------------------------------------------------------------------------------------------------------------------------------------------------------------------------------------------------------------------------------------------------------------------------------------------------------------------------------------------------------------------------------------------------------------------------------------------------------------|------------------------------------------------------------------------------------------------------------------------------------------------------------------------------------------------------------------------------------------------------------------------------------------------------------------------------------------------------------------------------------------------------------------------------------------------------------------------------------------------------------------------------------------------------------------------------------------------------------------------------------------------------------------------------------------------------------------------------------------------------------------------------------------------------------------------------------------------------------------------------------------------------------------------------------------------------------------------------------------------------------------------------------------------------------------------------------------------------------------------------------------------------------------------------------------------------------------------------------------------------------------------------------------------------------------------------------------------------------------------------------------------------------------------------------------------------------------------------------------------------------------------------------------------------|
| | 7136 S ABERDEEN ST | Owned by City | - | RS-3 | 6 ENGLEWOOD | Unverified | - |
| | 7316 S VINCENNES AVE 7359 S VINCENNES AVE | Owned by City Owned by City | - | B3-2 RT-4 | 6 GREATER GRAND CROSSING 6 GREATER GRAND CROSSING | Unverified Unverified | - |
| 20-29-209-003-0000 | 7205 S MAY ST | Owned by City | - | RS-3 | 6 ENGLEWOOD | Unverified | |
| 20-28-122-010-0000 | 7432 S PARNELL AVE | Owned by City | - | RS-3 | 6 ENGLEWOOD | Unverified | - |
| 20-28-200-006-0000 | 7120 S HARVARD AVE | Owned by City | - | RT-4 | 6 GREATER GRAND CROSSING | Unverified | - |
| 20-28-305-020-0000 | 7524 S EGGLESTON AVE | Owned by City | - | RT-4 | 6 GREATER GRAND CROSSING | Unverified | |
| 20-28-306-017-0000 | 7504 S STEWART AVE | Owned by City | - | RT-4 | 6 GREATER GRAND CROSSING | Unverified | |
| 20-28-309-004-0000 | 7609 S UNION AVE | Owned by City | - | RS-3 | 6 AUBURN GRESHAM | Unverified | - |
| 20-28-203-021-0000 | 7140 S WENTWORTH AVE | Owned by City | - | RT-4 | 6 GREATER GRAND CROSSING | Unverified | |
| 20-28-208-008-0000 | 7231 S STEWART AVE | Owned by City | - | RT-4 | 6 GREATER GRAND CROSSING | Unverified | |
| 20-29-108-011-0000 | 1307 W 71ST PL | Owned by City | - | RS-2 | 6 WEST ENGLEWOOD | Unverified | - |
| 20-28-210-026-0000 | 7246 S YALE AVE | Owned by City | - | RT-4 | 6 GREATER GRAND CROSSING | Unverified | - |
| 20-21-324-029-0000 | 7024 S WALLACE ST | Owned by City | - | RS-3 | 6 ENGLEWOOD | Unverified | - |
| 20-21-316-034-0000 | 6946 S WALLACE ST 7035 S EGGLESTON AVE | Owned by City | - | RS-3 RT-4 | 6 ENGLEWOOD 6 ENGLEWOOD | Unverified Unverified | - |
| 20-21-328-014-0000 20-21-301-014-0000 | 6747 S EMERALD AVE | Owned by City Owned by City | - | RT-4 | 6 ENGLEWOOD | Unverified | - |
| 20-22-206-022-0000 | 7336 S EVANS AVE | Owned by City | _ | RS-3 | 6 GREATER GRAND CROSSING | Unverified | |
| 20-21-306-035-0000 | 744 W 69TH ST | Owned by City | - | B3-2 | 6 ENGLEWOOD | Unverified | _ |
| 20-20-219-018-0000 | 6551 S CARPENTER ST | Owned by City | - | RS-3 | 6 ENGLEWOOD | Unverified | |
| 20-20-416-015-0000 | 6951 S RACINE AVE | Owned by City | - | B1-1 | 6 ENGLEWOOD | Unverified | |
| 20-27-214-014-0000 | 7235 S LANGLEY AVE | Owned by City | - | RS-3 | 6 GREATER GRAND CROSSING | Unverified | |
| 20-21-423-013-0000 | 7010 S PERRY AVE | Owned by City | - | RS-3 | 6 GREATER GRAND CROSSING | Unverified | - |
| 20-22-421-038-0000 | 7040 S RHODES AVE | Owned by City | - | RS-3 | 6 GREATER GRAND CROSSING | Unverified | - |
| 20-20-419-007-0000 | 1011 W 69TH ST | Owned by City | - | RS-3 | 6 ENGLEWOOD | Unverified | - |
| 20-28-106-013-0000 | 7155 S NORMAL BLVD | Owned by City | - | RT-4 | 6 ENGLEWOOD | Unverified | |
| 20-21-317-011-0000 | 6938 S PARNELL AVE | Owned by City | - | RT-4 | 6 ENGLEWOOD | Verified | 3/17/2000 - |
| 20-20-219-022-0000 | 6500 S MORGAN ST | Owned by City | - | RS-3 RS-3 | 6 ENGLEWOOD | Partially Verified | - |
| 20-20-228-017-0000 20-20-230-002-0000 | 6645 S MORGAN ST 6603 S PEORIA ST | Owned by City Owned by City | - | RS-3 | 6 ENGLEWOOD 6 ENGLEWOOD | Unverified Unverified | |
| 20-21-125-009-0000 | 649 W 66TH ST | Owned by City | - | RT-4 | 6 ENGLEWOOD | Unverified | |
| 20-20-222-018-0000 | 6545 S PEORIA ST | Owned by City | _ | RS-3 | 6 ENGLEWOOD | Unverified | |
| 20-20-220-034-0000 | 6521 S SANGAMON ST | Owned by City | - | RS-3 | 6 ENGLEWOOD | Unverified | _ |
| 20-21-125-035-0000 | 6638 S LOWE AVE | Owned by City | - | RT-4 | 6 ENGLEWOOD | Partially Verified | _ |
| 20-21-126-028-0000 | 6624 S PARNELL AVE | Owned by City | - | RT-4 | 6 ENGLEWOOD | Partially Verified | |
| 20-21-416-038-0000 | 6911 S PERRY AVE | Owned by City | - | RS-3 | 6 GREATER GRAND CROSSING | Unverified | |
| 20-28-108-014-0000 | 7235 S HALSTED ST | Owned by City | - | B1-2 | 6 ENGLEWOOD | Unverified | - |
| 20-28-200-013-0000 | 7138 S HARVARD AVE | Owned by City | - | RT-4 | 6 GREATER GRAND CROSSING | Unverified | - |
| 20-27-206-023-0000 | 708 E 72ND ST | Owned by City | - | RS-3 | 6 GREATER GRAND CROSSING | Unverified | - |
| 20-28-324-013-0000 | 7839 S LOWE AVE | Owned by City | - | RS-3 | 6 AUBURN GRESHAM | Unverified | |
| 20-28-209-011-0000 | 7239 S HARVARD AVE | Owned by City | - | RM-5 | 6 GREATER GRAND CROSSING | Unverified | - |
| 20-21-324-026-0000 | 7018 S WALLACE ST | Owned by City | - | RS-3 | 6 ENGLEWOOD | Unverified | - |
| 20-21-308-020-0000 | 6820 S LOWE AVE | Owned by City | - | RT-4 | 6 ENGLEWOOD | Unverified | - |
| 20-20-327-035-0000 | 7042 S LOOMIS BLVD | Owned by City | - | RS-3 | 6 WEST ENGLEWOOD | Unverified | - |
| 20-21-326-035-0000 | 7056 S NORMAL BLVD 6633 S PERRY AVE | Owned by City Owned by City | - | RT-4 RS-3 | 6 ENGLEWOOD 6 GREATER GRAND CROSSING | Unverified Unverified | - |
| 20-21-218-012-0000 20-22-315-001-0000 | 6901 S INDIANA AVE | Owned by City | - | B3-1 | 6 GREATER GRAND CROSSING | Unverified | |
| 20-21-302-026-0000 | 6714 S LOWE AVE | Owned by City | _ | RT-4 | 6 ENGLEWOOD | Unverified | |
| 20-21-303-013-0000 | 6722 S PARNELL AVE | Owned by City | - | RT-4 | 6 ENGLEWOOD | Unverified | _ |
| 20-22-414-017-0000 | 6949 S DR MARTIN LUTHER KING JR DR | Owned by City | - | RS-3 | 6 GREATER GRAND CROSSING | Unverified | _ |
| 20-21-307-025-0000 | 6828 S UNION AVE | Owned by City | - | RT-4 | 6 ENGLEWOOD | Unverified | |
| 20-21-308-004-0000 | 6817 S UNION AVE | Owned by City | - | RT-4 | 6 ENGLEWOOD | Unverified | |
| 20-20-419-001-0000 | 1025 W 69TH ST | Owned by City | - | RS-3 | 6 ENGLEWOOD | Unverified | - |
| 20-27-231-022-0000 | 7422 S COTTAGE GROVE AVE | Owned by City | - | B3-2 | 6 GREATER GRAND CROSSING | Unverified | - |
| 20-20-227-026-0000 | 6624 S MORGAN ST | Owned by City | - | RS-3 | 6 ENGLEWOOD | Unverified | - |
| 20-20-430-024-0000 | 7036 S GREEN ST | Owned by City | - | RT-4 | 6 ENGLEWOOD | Unverified | |
| 20-28-105-003-0000 | 7127 S PARNELL AVE | Owned by City | - | RT-4 | 6 ENGLEWOOD | Unverified | - |
| 20-20-219-023-0000 | 6502 S MORGAN ST | Owned by City | - | RS-3 | 6 ENGLEWOOD | Partially Verified | - |
| 20-21-125-020-0000 | 6612 S LOWE AVE | Owned by City | - | RT-4 | 6 ENGLEWOOD | Unverified | - |
| 20-21-125-008-0000 20-20-221-020-0000 | 651 W 66TH ST 6549 S SANGAMON ST | Owned by City Owned by City | - | RT-4 RS-3 | 6 ENGLEWOOD 6 ENGLEWOOD | Unverified Unverified | - |
| 20-20-221-020-0000 | 6634 S UNION AVE | Owned by City | - | RT-4 | 6 ENGLEWOOD | Partially Verified | - |
| | | | | RT-4 | 0 11101111000 | | |
| 20-21-126-039-0000 | | | | | 6 ENGLEWOOD | | |
| 20-21-126-039-0000 20-21-129-024-0000 | 6600 S PARNELL AVE | Owned by City | - | | 6 ENGLEWOOD 6 ENGLEWOOD | Partially Verified | |
| 20-21-126-039-0000 20-21-129-024-0000 20-20-423-016-0000 | | | - | PD 336 RT-4 | 6 ENGLEWOOD 6 ENGLEWOOD 6 ENGLEWOOD | | - - - 12/6/1979 - |
| 20-21-129-024-0000 | 6600 S PARNELL AVE 411 W 66TH ST | Owned by City Owned by City | - | PD 336 | 6 ENGLEWOOD | Partially Verified Partially Verified | 12/6/1979 - |
| 20-21-129-024-0000 20-20-423-016-0000 | 6600 S PARNELL AVE 411 W 66TH ST 6951 S GREEN ST | Owned by City Owned by City Owned by City | - | PD 336 RT-4 | 6 ENGLEWOOD 6 ENGLEWOOD | Partially Verified Partially Verified Verified | 12/6/1979 |
| 20-21-129-024-0000 20-20-423-016-0000 20-28-223-013-0000 | 6600 S PARNELL AVE 411 W 66TH ST 6951 S GREEN ST 7439 S STEWART AVE | Owned by City Owned by City Owned by City Owned by City | - | PD 336 RT-4 RT-4 | 6 ENGLEWOOD 6 ENGLEWOOD 6 GREATER GRAND CROSSING | Partially Verified Partially Verified Verified Unverified | 12/6/1979 |
| 20-21-129-024-0000 20-20-423-016-0000 20-28-223-013-0000 20-28-125-016-0000 20-28-200-001-0000 20-28-309-029-0000 | 6600 S PARNELL AVE 411 W 66TH ST 6951 S GREEN ST 7439 S STEWART AVE 7400 S STEWART AVE 7101 S STEWART AVE 7640 S LOWE AVE | Owned by City Owned by City Owned by City Owned by City Owned by City Owned by City Owned by City | - - - - | PD 336 RT-4 RT-4 RT-4 B3-2 RS-3 | 6 ENGLEWOOD 6 ENGLEWOOD 6 GREATER GRAND CROSSING 6 GREATER GRAND CROSSING 6 GREATER GRAND CROSSING 6 AUBURN GRESHAM | Partially Verified Partially Verified Verified Unverified Unverified Unverified Unverified | 12/6/1979 - |
| 20-21-129-024-0000 20-20-423-016-0000 20-28-223-013-0000 20-28-125-016-0000 20-28-200-001-0000 20-28-309-0000 20-28-309-0000 | 6600 S PARNELL AVE 411 W 66TH ST 6951 S GREEN ST 7439 S STEWART AVE 7400 S STEWART AVE 7101 S STEWART AVE 7640 S LOWE AVE 7835 S LOWE AVE | Owned by City Owned by City | | PD 336 RT-4 RT-4 RT-4 B3-2 RS-3 | 6 ENGLEWOOD 6 ENGLEWOOD 6 GREATER GRAND CROSSING 6 GREATER GRAND CROSSING 6 GREATER GRAND CROSSING 6 AUBURN GRESHAM 6 AUBURN GRESHAM | Partially Verified Partially Verified Verified Unverified Unverified Unverified Unverified Unverified | 12/6/1979 - |
| 20-21-129-024-0000 20-20-423-016-0000 20-28-223-013-0000 20-28-125-016-0000 20-28-200-001-0000 20-28-309-029-0000 20-28-324-012-0000 20-28-324-012-0000 | 6600 S PARNELL AVE 411 W 66TH ST 6951 S GREEN ST 7439 S STEWART AVE 7400 S STEWART AVE 7101 S STEWART AVE 7640 S LOWE AVE 7351 S PERRY AVE | Owned by City | - - - | PD 336 RT-4 RT-4 RT-4 B3-2 RS-3 RS-3 | 6 ENGLEWOOD 6 ENGLEWOOD 6 GREATER GRAND CROSSING 6 GREATER GRAND CROSSING 6 GREATER GRAND CROSSING 6 AUBURN GRESHAM 6 AUBURN GRESHAM 6 GREATER GRAND CROSSING | Partially Verified Partially Verified Verified Unverified Unverified Unverified Unverified Unverified Unverified | 12/6/1979 - |
| 20-21-129-024-0000 20-20-423-016-0000 20-28-223-013-0000 20-28-125-016-0000 20-28-309-029-0000 20-28-309-029-0000 20-28-324-012-0000 20-28-326-018-0000 20-28-317-015-0000 | 6600 S PARNELL AVE 411 W 66TH ST 6951 S GREEN ST 7439 S STEWART AVE 7400 S STEWART AVE 7101 S STEWART AVE 7640 S LOWE AVE 7835 S LOWE AVE 75151 S PERRY AVE 7757 S LOWE AVE | Owned by City Owned by City | | PD 336 RT-4 RT-4 RT-4 B3-2 RS-3 RS-3 RS-3 | 6 ENGLEWOOD 6 ENGLEWOOD 6 GREATER GRAND CROSSING 6 GREATER GRAND CROSSING 6 GREATER GRAND CROSSING 6 AUBURN GRESHAM 6 AUBURN GRESHAM 6 GREATER GRAND CROSSING 6 AUBURN GRESHAM 6 AUBURN GRESHAM | Partially Verified Partially Verified Verified Unverified Unverified Unverified Unverified Unverified Unverified Unverified Unverified | |
| 20-21-129-024-0000 20-20-423-016-0000 20-28-223-013-0000 20-28-125-016-0000 20-28-200-001-0000 20-28-200-001-0000 20-28-324-012-0000 20-28-317-015-0000 20-28-317-015-0000 20-21-306-022-0000 | 6600 S PARNELL AVE 411 W 66TH ST 6951 S GREEN ST 7439 S STEWART AVE 7400 S STEWART AVE 7101 S STEWART AVE 7640 S LOWE AVE 7835 S LOWE AVE 7151 S PERRY AVE 7757 S LOWE AVE 6808 S EMERALD AVE | Owned by City Owned by City | - - - | PD 336 RT-4 RT-4 RT-4 B3-2 RS-3 RS-3 RS-3 RT-4 RT-4 | 6 ENGLEWOOD 6 ENGLEWOOD 6 GREATER GRAND CROSSING 6 GREATER GRAND CROSSING 6 GREATER GRAND CROSSING 6 AUBURN GRESHAM 6 AUBURN GRESHAM 6 GREATER GRAND CROSSING 6 AUBURN GRESHAM 6 ENGLEWOOD | Partially Verified Partially Verified Verified Unverified Unverified Unverified Unverified Unverified Unverified Unverified Unverified Verified | 12/6/1979 - |
| 20-21-129-024-0000 20-20-423-016-0000 20-28-223-013-0000 20-28-125-016-0000 20-28-200-001-0000 20-28-309-029-0000 20-28-324-012-0000 20-28-324-012-0000 20-28-317-015-0000 20-21-306-022-0000 20-20-319-006-0000 | 6600 S PARNELL AVE 411 W 66TH ST 6951 S GREEN ST 7439 S STEWART AVE 7400 S STEWART AVE 7101 S STEWART AVE 7640 S LOWE AVE 7535 S LOWE AVE 7151 S PERRY AVE 7757 S LOWE AVE 6808 S EMERALD AVE 1413 W 69TH ST | Owned by City | - - - | PD 336 RT-4 RT-4 RT-4 B3-2 RS-3 RS-3 RS-3 RT-4 RT-4 | 6 ENGLEWOOD 6 ENGLEWOOD 6 ENGLETER GRAND CROSSING 6 GREATER GRAND CROSSING 6 GREATER GRAND CROSSING 6 AUBURN GRESHAM 6 AUBURN GRESHAM 6 GREATER GRAND CROSSING 6 AUBURN GRESHAM 6 GREATER GRAND CROSSING 6 AUBURN GRESHAM 6 ENGLEWOOD 6 WEST ENGLEWOOD | Partially Verified Partially Verified Verified Unverified Unverified Unverified Unverified Unverified Unverified Unverified Unverified Unverified Unverified | |
| 20-21-129-024-0000 20-20-423-016-0000 20-28-223-013-0000 20-28-125-016-0000 20-28-125-016-0000 20-28-309-029-0000 20-28-324-012-0000 20-28-317-015-0000 20-21-306-0022-0000 20-20-319-006-0000 20-20-319-006-0000 20-20-323-023-0000 | 6600 S PARNELL AVE 411 W 66TH ST 6951 S GREEN ST 7439 S STEWART AVE 7400 S STEWART AVE 7101 S STEWART AVE 7640 S LOWE AVE 7835 S LOWE AVE 7151 S PERRY AVE 7757 S LOWE AVE 6808 S EMERALD AVE | Owned by City | - - - | PD 336 RT-4 RT-4 RT-4 B3-2 RS-3 RS-3 RS-3 RT-4 RT-4 | 6 ENGLEWOOD 6 ENGLEWOOD 6 GREATER GRAND CROSSING 6 GREATER GRAND CROSSING 6 GREATER GRAND CROSSING 6 AUBURN GRESHAM 6 AUBURN GRESHAM 6 AUBURN GRESHAM 6 EREATER GRAND CROSSING 6 AUBURN GRESHAM 6 ENGLEWOOD 6 WEST ENGLEWOOD | Partially Verified Partially Verified Verified Unverified Unverified Unverified Unverified Unverified Unverified Unverified Unverified Verified | |
| 20-21-129-024-0000 20-20-423-016-0000 20-28-223-013-0000 20-28-125-016-0000 20-28-200-001-0000 20-28-309-029-0000 20-28-324-012-0000 20-28-324-012-0000 20-28-317-015-0000 20-21-306-022-0000 20-20-319-006-0000 | 6600 S PARNELL AVE 411 W 66TH ST 6951 S GREEN ST 7439 S STEWART AVE 7400 S STEWART AVE 7101 S STEWART AVE 7640 S LOWE AVE 7835 S LOWE AVE 7835 S LOWE AVE 7757 S LOWE AVE 6808 S EMERALD AVE 1413 W 69TH ST 6934 S RACINE AVE | Owned by City | - - - | PD 336 RT-4 RT-4 RT-4 B3-2 RS-3 RS-3 RS-3 RT-4 RT-4 RS-3 B1-1 | 6 ENGLEWOOD 6 ENGLEWOOD 6 ENGLETER GRAND CROSSING 6 GREATER GRAND CROSSING 6 GREATER GRAND CROSSING 6 AUBURN GRESHAM 6 AUBURN GRESHAM 6 GREATER GRAND CROSSING 6 AUBURN GRESHAM 6 GREATER GRAND CROSSING 6 AUBURN GRESHAM 6 ENGLEWOOD 6 WEST ENGLEWOOD | Partially Verified Partially Verified Verified Unverified Unverified Unverified Unverified Unverified Unverified Unverified Unverified Unverified Unverified Unverified Unverified Unverified Unverified Unverified Unverified Unverified Unverified Unverified Unverified Unverified Unverified Unverified | |
| 20-21-129-024-0000 20-20-423-016-0000 20-28-223-013-0000 20-28-125-016-0000 20-28-200-001-0000 20-28-309-029-0000 20-28-324-012-0000 20-28-317-015-0000 20-28-317-015-0000 20-21-306-022-0000 20-20-319-006-0000 20-20-319-006-0000 20-21-308-006-0000 20-21-308-006-0000 20-21-308-010-0000 | 6600 S PARNELL AVE 411 W 66TH ST 6951 S GREEN ST 7439 S STEWART AVE 7400 S STEWART AVE 7101 S STEWART AVE 7640 S LOWE AVE 7835 S LOWE AVE 7151 S PERRY AVE 7757 S LOWE AVE 6808 S EMERALD AVE 1413 W 69TH ST 6934 S RACINE AVE 6839 S UNION AVE | Owned by City | - - - - - | PD 336 RT-4 RT-4 B3-2 RS-3 RS-3 RS-3 RT-4 RT-4 RS-3 B1-1 RT-4 | 6 ENGLEWOOD 6 ENGLEWOOD 6 GREATER GRAND CROSSING 6 GREATER GRAND CROSSING 6 GREATER GRAND CROSSING 6 AUBURN GRESHAM 6 AUBURN GRESHAM 6 GREATER GRAND CROSSING 6 AUBURN GRESHAM 6 GREATER GRAND CROSSING 6 AUBURN GRESHAM 6 ENGLEWOOD 6 WEST ENGLEWOOD 6 ENGLEWOOD 6 ENGLEWOOD 6 ENGLEWOOD | Partially Verified Partially Verified Verified Unverified | |
| 20-21-129-024-0000 20-20-423-016-0000 20-28-223-013-0000 20-28-125-016-0000 20-28-200-001-0000 20-28-200-001-0000 20-28-324-012-0000 20-28-326-018-0000 20-28-306-018-0000 20-28-319-006-0000 20-20-319-006-0000 20-20-308-3023-0000 20-21-308-006-0000 | 6600 S PARNELL AVE 411 W 66TH ST 6951 S GREEN ST 7439 S STEWART AVE 7400 S STEWART AVE 7101 S STEWART AVE 7640 S LOWE AVE 7835 S LOWE AVE 7835 S LOWE AVE 7575 S LOWE AVE 6808 S EMERALD AVE 1413 W 69TH ST 6934 S RACINE AVE 6723 S UNION AVE | Owned by City | - - - - - | PD 336 RT-4 RT-4 RT-4 B3-2 RS-3 RS-3 RS-3 RT-4 RT-4 RS-3 B1-1 RT-4 | 6 ENGLEWOOD 6 ENGLEWOOD 6 GREATER GRAND CROSSING 6 GREATER GRAND CROSSING 6 GREATER GRAND CROSSING 6 GREATER GRAND CROSSING 6 AUBURN GRESHAM 6 AUBURN GRESHAM 6 GREATER GRAND CROSSING 6 AUBURN GRESHAM 6 ENGLEWOOD 6 WEST ENGLEWOOD 6 ENGLEWOOD 6 ENGLEWOOD | Partially Verified Partially Verified Verified Unverified | |
| 20-21-129-024-0000 20-20-423-016-0000 20-28-223-013-0000 20-28-125-016-0000 20-28-125-016-0000 20-28-309-029-0000 20-28-324-012-0000 20-28-317-015-0000 20-21-306-0022-0000 20-20-319-006-0000 20-21-308-005-0000 20-21-308-005-0000 20-21-308-005-0000 20-21-308-005-0000 20-21-308-005-0000 20-21-308-005-0000 20-21-308-005-0000 20-21-308-005-0000 20-21-308-005-0000 | 6600 S PARNELL AVE 411 W 66TH ST 6951 S GREEN ST 7439 S STEWART AVE 7400 S STEWART AVE 7400 S LOWE AVE 7835 S LOWE AVE 7835 S LOWE AVE 7757 S LOWE AVE 7757 S LOWE AVE 6808 S EMERALD AVE 1413 W 69TH ST 6934 S RACINE AVE 6723 S UNION AVE 6733 S UNION AVE 6339 S UNION AVE 7033 S ADA ST | Owned by City | - - - - - | PD 336 RT-4 RT-4 B3-2 RS-3 RS-3 RT-4 RT-4 RS-3 B1-1 RT-4 RT-4 RS-3 RT-4 | 6 ENGLEWOOD 6 ENGLEWOOD 6 GREATER GRAND CROSSING 6 GREATER GRAND CROSSING 6 GREATER GRAND CROSSING 6 AUBURN GRESHAM 6 AUBURN GRESHAM 6 GREATER GRAND CROSSING 6 AUBURN GRESHAM 6 GREATER GRAND CROSSING 6 AUBURN GRESHAM 6 ENGLEWOOD 6 WEST ENGLEWOOD 6 ENGLEWOOD | Partially Verified Partially Verified Verified Unverified | |
| 20-21-129-024-0000 20-20-423-016-0000 20-28-213-013-0000 20-28-125-016-0000 20-28-200-001-0000 20-28-304-012-0000 20-28-324-012-0000 20-28-334-012-0000 20-21-306-002-0000 20-21-306-002-0000 20-21-308-010-0000 20-21-308-010-0000 20-21-308-010-0000 20-20-329-013-0000 20-21-308-010-0000 20-21-328-036-0000 20-21-328-036-0000 20-21-328-036-0000 20-21-328-036-0000 | 6600 S PARNELL AVE 411 W 66TH ST 6951 S GREEN ST 7439 S STEWART AVE 7400 S STEWART AVE 7400 S LOWE AVE 7835 S LOWE AVE 7835 S LOWE AVE 7757 S LOWE AVE 7757 S LOWE AVE 46808 S EMERALD AVE 4113 W 69TH ST 6934 S RACINE AVE 6723 S UNION AVE 6733 S UNION AVE 7033 S ADA ST 6748 S SANGAMON ST 6615 S STEWART AVE 7052 S STEWART AVE | Owned by City | | PD 336 RT-4 RT-4 RT-4 B3-2 RS-3 RS-3 RT-4 RS-3 B1-1 RT-4 RS-3 RT-4 RT-4 RT-4 RT-4 | 6 ENGLEWOOD 6 ENGLEWOOD 6 GREATER GRAND CROSSING 6 GREATER GRAND CROSSING 6 GREATER GRAND CROSSING 6 GREATER GRAND CROSSING 6 AUBURN GRESHAM 6 AUBURN GRESHAM 6 GREATER GRAND CROSSING 6 AUBURN GRESHAM 6 ENGLEWOOD 6 WEST ENGLEWOOD 6 ENGLEWOOD | Partially Verified Partially Verified Verified Unverified | |
| 20-21-129-024-0000 20-20-423-016-0000 20-28-213-016-0000 20-28-125-016-0000 20-28-200-001-0000 20-28-200-001-0000 20-28-206-018-0000 20-28-206-018-0000 20-28-206-018-0000 20-21-306-022-0000 20-20-319-006-0000 20-21-308-010-0000 20-21-308-010-0000 20-21-308-010-0000 20-21-308-010-0000 20-21-308-010-0000 20-21-308-010-0000 20-21-308-010-0000 20-21-214-006-0000 20-21-214-006-0000 20-21-214-006-0000 20-21-400-0000 20-21-400-00000 20-21-400-0010000 | 6600 S PARNELL AVE 411 W 66TH ST 7439 S STEWART AVE 7400 S STEWART AVE 7400 S STEWART AVE 7610 S LOWE AVE 7835 S LOWE AVE 7835 S LOWE AVE 7757 S LOWE AVE 7757 S LOWE AVE 6808 S EMERALD AVE 413 W 69TH ST 6934 S RACINE AVE 6839 S UNION AVE 6839 S UNION AVE 6339 S UNION AVE 6335 S STEWART AVE 6705 S STEWART AVE 6705 S STEWART AVE 6707 S STEWART AVE | Owned by City | | PD 336 RT-4 RT-4 RT-4 B3-2 RS-3 RS-3 RS-3 RT-4 RT-4 RT-4 RT-4 RT-4 RT-4 RT-4 RT-4 | 6 ENGLEWOOD 6 ENGLEWOOD 6 ENGLEMOOD 6 GREATER GRAND CROSSING 6 GREATER GRAND CROSSING 6 GREATER GRAND CROSSING 6 GREATER GRAND CROSSING 6 AUBURN GRESHAM 6 AUBURN GRESHAM 6 GREATER GRAND CROSSING 6 AUBURN GRESHAM 6 ENGLEWOOD 6 WEST ENGLEWOOD 6 ENGLEWOOD | Partially Verified Partially Verified Verified Unverified | |
| 20-21-129-024-0000 20-20-423-016-0000 20-28-213-013-0000 20-28-2125-016-0000 20-28-200-001-0000 20-28-309-029-0000 20-28-324-012-0000 20-28-317-015-0000 20-28-317-015-0000 20-21-319-006-0000 20-20-319-006-0000 20-21-318-006-0000 20-21-318-006-0000 20-21-318-006-0000 20-21-318-006-0000 20-21-318-006-0000 20-21-328-013-0000 20-21-328-036-0000 20-21-328-036-0000 20-21-328-036-0000 20-21-328-036-0000 20-21-218-010-0000 20-21-218-010-0000 | 6600 S PARNELL AVE 411 W 66TH ST 6951 S GREEN ST 7439 S STEWART AVE 7400 S STEWART AVE 7400 S STEWART AVE 7610 S LOWE AVE 7835 S LOWE AVE 6808 S EMERALD AVE 1413 W 69TH ST 6934 S RACINE AVE 6828 S UNION AVE 6839 S UNION AVE 7033 S ADA ST 6748 S SANGAMON ST 6615 S STEWART AVE 7052 S STEWART AVE 6707 S STEWART AVE 6625 S PERRY AVE | Owned by City | | PD 336 RT-4 RT-4 RT-4 B3-2 RS-3 RS-3 RT-4 RT-4 RT-4 RT-4 RT-4 RS-3 RT-4 RT-4 RT-4 RT-4 RT-4 RT-4 RT-4 RT-4 | 6 ENGLEWOOD 6 ENGLEWOOD 6 ENGLEWOOD 6 GREATER GRAND CROSSING 6 GREATER GRAND CROSSING 6 GREATER GRAND CROSSING 6 AUBURN GRESHAM 6 AUBURN GRESHAM 6 GREATER GRAND CROSSING 6 AUBURN GRESHAM 6 ENGLEWOOD 6 WEST ENGLEWOOD 6 WEST ENGLEWOOD 6 ENGLEWOOD 6 WEST ENGLEWOOD 6 GREATER GRAND CROSSING | Partially Verified Partially Verified Verified Unverified | |
| 20-21-129-024-0000 20-20-423-016-0000 20-28-213-013-0000 20-28-125-016-0000 20-28-200-001-0000 20-28-300-001-0000 20-28-324-012-0000 20-28-334-012-0000 20-28-317-015-0000 20-21-306-0022-0000 20-21-308-0010-0000 20-21-308-010-0000 20-21-308-010-0000 20-21-328-036-0000 20-21-328-036-0000 20-21-328-036-0000 20-21-328-036-0000 20-21-328-036-0000 20-21-340-0010-0000 20-21-340-001-0000 20-21-340-001-0000 20-21-310-0000 20-21-310-0000 20-21-310-00000 20-21-310-0000 | 6600 S PARNELL AVE 411 W 66TH ST 7439 S STEWART AVE 7400 S STEWART AVE 7400 S STEWART AVE 7610 S LOWE AVE 7835 S LOWE AVE 7757 S LOWE AVE 7757 S LOWE AVE 6808 S EMERALD AVE 1413 W 69TH ST 6934 S RACINE AVE 6723 S UNION AVE 6733 S UNION AVE 7033 S ADA ST 6748 S SANGAMON ST 6615 S STEWART AVE 7052 S STEWART AVE 6707 S STEWART AVE 6707 S STEWART AVE 6716 S NORMAL BLVD | Owned by City | | PD 336 RT-4 RT-4 RT-4 RT-4 RT-6 RT-9 RT-9 RT-9 RT-9 RT-9 RT-9 RT-9 RT-9 | 6 ENGLEWOOD 6 ENGLEWOOD 6 GREATER GRAND CROSSING 6 GREATER GRAND CROSSING 6 GREATER GRAND CROSSING 6 GREATER GRAND CROSSING 6 AUBURN GRESHAM 6 AUBURN GRESHAM 6 ENGLEWOOD 6 WEST ENGLEWOOD 6 WEST ENGLEWOOD 6 GREATER GRAND CROSSING 6 GREATER GRAND CROSSING | Partially Verified Partially Verified Verified Unverified | |
| 20-21-129-024-0000 20-20-423-016-0000 20-28-213-016-0000 20-28-125-016-0000 20-28-200-001-0000 20-28-200-001-0000 20-28-206-018-0000 20-28-324-012-0000 20-28-324-012-0000 20-21-306-022-0000 20-21-306-022-0000 20-21-308-010-0000 20-21-308-010-0000 20-21-308-010-0000 20-21-308-010-0000 20-21-308-010-0000 20-21-308-010-0000 20-21-308-010-0000 20-21-218-010-0000 20-21-218-010-0000 20-21-218-010-0000 20-21-308-010-0000 20-21-308-010-0000 20-21-308-010-0000 20-21-308-010-0000 20-21-308-010-0000 20-21-308-010-0000 20-21-308-010-0000 20-21-308-010-0000 20-21-308-010-0000 20-21-304-042-0000 20-21-40-0-010-0000 20-21-308-010-0000 | 6600 S PARNELL AVE 411 W 66TH ST 7439 S STEWART AVE 7400 S STEWART AVE 7400 S STEWART AVE 7501 S STEWART AVE 7604 S LOWE AVE 7515 PERRY AVE 7575 S LOWE AVE 7575 S LOWE AVE 6808 S EMERALD AVE 1413 W 69TH ST 6934 S RACINE AUE 6839 S LINION AVE 6635 S STEWART AVE 6703 S STEWART AVE 6705 S STEWART AVE 6707 S STEWART AVE 6707 S STEWART AVE 6716 S NORMAL BLVD 7040 S PRINCETON AVE | Owned by City | | PD 336 RT-4 RT-4 RT-4 B3-2 RS-3 RS-3 RS-3 RS-3 RT-4 RT-4 RT-4 RT-4 RT-4 RT-4 RT-4 RT-4 | 6 ENGLEWOOD 6 ENGLEWOOD 6 GREATER GRAND CROSSING 6 GREATER GRAND CROSSING 6 GREATER GRAND CROSSING 6 GREATER GRAND CROSSING 6 AUBURN GRESHAM 6 AUBURN GRESHAM 6 GREATER GRAND CROSSING 6 AUBURN GRESHAM 6 ENGLEWOOD 6 WEST ENGLEWOOD 6 GREATER GRAND CROSSING 6 ENGLEWOOD 6 GREATER GRAND CROSSING | Partially Verified Partially Verified Verified Unverified | |
| 20-21-129-024-0000 20-20-423-016-0000 20-28-213-018-0000 20-28-125-016-0000 20-28-125-016-0000 20-28-309-029-0000 20-28-324-012-0000 20-28-314-012-0000 20-28-317-015-0000 20-21-306-0022-0000 20-21-306-0022-0000 20-21-308-006-0000 20-21-308-010-0000 20-21-308-010-0000 20-21-308-006-0000 20-21-308-006-0000 20-21-308-006-0000 20-21-38-308-0000 20-21-38-308-0000 20-21-318-308-0000 20-21-318-010-0000 20-21-318-010-0000 20-21-304-0042-0000 20-21-304-042-0000 20-21-342-034-0000 | 6600 S PARNELL AVE 411 W 66TH ST 6951 S GREEN ST 7439 S STEWART AVE 7400 S STEWART AVE 7400 S STEWART AVE 7600 S LOWE AVE 7835 S LOWE AVE 7835 S LOWE AVE 7835 S LOWE AVE 7835 S LOWE AVE 6808 S EMERALD AVE 1413 W 69TH ST 6934 S RACINE AVE 6723 S UNION AVE 6839 S UNION AVE 7033 S ADA ST 6748 S SANGAMON ST 6615 S STEWART AVE 7052 S STEWART AVE 6707 S STEWART AVE 6725 S PERRY AVE 6726 S NORMAL BLVD 7040 S PRINCETON AVE 6842 S GREEN ST | Owned by City | | PD 336 RT-4 RT-4 RT-4 RT-4 RT-6 B3-2 RS-3 RS-3 RS-3 RT-4 RT-4 RS-3 RT-4 RT-4 RS-3 RT-4 RT-4 RT-4 RT-4 RT-4 RT-4 RT-4 RT-4 | 6 ENGLEWOOD 6 ENGLEWOOD 6 GREATER GRAND CROSSING 6 GREATER GRAND CROSSING 6 GREATER GRAND CROSSING 6 GREATER GRAND CROSSING 6 AUBURN GRESHAM 6 AUBURN GRESHAM 6 GREATER GRAND CROSSING 6 AUBURN GRESHAM 6 ENGLEWOOD 6 WEST ENGLEWOOD 6 WEST ENGLEWOOD 6 GREATER GRAND CROSSING 6 ENGLEWOOD 6 GREATER GRAND CROSSING 6 GREATER GRAND CROSSING 6 ENGLEWOOD | Partially Verified Partially Verified Verified Unverified | |
| 20-21-129-024-0000 20-20-423-016-0000 20-28-213-018-0000 20-28-125-016-0000 20-28-200-001-0000 20-28-200-001-0000 20-28-324-012-0000 20-28-334-012-0000 20-28-319-015-0000 20-21-306-0022-0000 20-21-308-010-0000 20-21-308-010-0000 20-21-308-010-0000 20-21-328-036-0000 20-21-328-036-0000 20-21-328-036-0000 20-21-328-036-0000 20-21-328-036-0000 20-21-3400-0000 20-21-3400-0000 20-21-3400-0000 20-21-3400-0000 20-21-3400-0000 20-21-3400-0000 20-21-3400-0000 20-21-3400-0000 20-21-3400-0000 20-21-3400-0000 20-21-3400-0000 20-21-3400-0000 20-21-3400-0000 20-21-3400-0000 20-21-3400-0000 20-21-307-005-0000 | 6600 S PARNELL AVE 411 W 66TH ST 7439 S STEWART AVE 7400 S STEWART AVE 7400 S STEWART AVE 7610 S STEWART AVE 7615 S PERRY AVE 7757 S LOWE AVE 7757 S LOWE AVE 6800 S EMERALD AVE 1413 W 69TH ST 6934 S RACINE AVE 6723 S UNION AVE 6733 S UNION AVE 7033 S ADA ST 6748 S SANGAMON ST 6615 S STEWART AVE 7052 S STEWART AVE 6707 S STEWART AVE 6707 S STEWART AVE 6716 S NORMAL BLVD 7040 S PRINCETON AVE 6842 S GREEN ST 68409 S EMERALD AVE | Owned by City | | PD 336 RT-4 RT-4 RT-4 RT-4 RT-5 RS-3 RS-3 RS-3 RS-3 RS-3 RS-3 RT-4 RT-4 RT-4 RT-4 RT-4 RT-4 RT-4 RT-4 | 6 ENGLEWOOD 6 ENGLEWOOD 6 GREATER GRAND CROSSING 6 GREATER GRAND CROSSING 6 GREATER GRAND CROSSING 6 GREATER GRAND CROSSING 6 AUBURN GRESHAM 6 AUBURN GRESHAM 6 GREATER GRAND CROSSING 6 AUBURN GRESHAM 6 ENGLEWOOD 6 WEST ENGLEWOOD 6 GREATER GRAND CROSSING 6 ENGLEWOOD 6 ENGLEWOOD 6 GREATER GRAND CROSSING 6 ENGLEWOOD | Partially Verified Partially Verified Verified Unverified | |
| 20-21-129-024-0000 20-20-423-016-0000 20-28-213-018-0000 20-28-125-016-0000 20-28-125-016-0000 20-28-309-029-0000 20-28-324-012-0000 20-28-314-012-0000 20-28-317-015-0000 20-21-306-0022-0000 20-21-306-0022-0000 20-21-308-006-0000 20-21-308-010-0000 20-21-308-010-0000 20-21-308-006-0000 20-21-308-006-0000 20-21-308-006-0000 20-21-38-308-0000 20-21-38-308-0000 20-21-318-308-0000 20-21-318-010-0000 20-21-318-010-0000 20-21-304-0042-0000 20-21-304-042-0000 20-21-342-034-0000 | 6600 S PARNELL AVE 411 W 66TH ST 6951 S GREEN ST 7439 S STEWART AVE 7400 S STEWART AVE 7400 S STEWART AVE 7600 S LOWE AVE 7835 S LOWE AVE 7835 S LOWE AVE 7835 S LOWE AVE 7835 S LOWE AVE 6808 S EMERALD AVE 1413 W 69TH ST 6934 S RACINE AVE 6723 S UNION AVE 6839 S UNION AVE 7033 S ADA ST 6748 S SANGAMON ST 6615 S STEWART AVE 7052 S STEWART AVE 6707 S STEWART AVE 6725 S PERRY AVE 6726 S NORMAL BLVD 7040 S PRINCETON AVE 6842 S GREEN ST | Owned by City | | PD 336 RT-4 RT-4 RT-4 RT-4 RT-6 B3-2 RS-3 RS-3 RS-3 RT-4 RT-4 RS-3 RT-4 RT-4 RS-3 RT-4 RT-4 RT-4 RT-4 RT-4 RT-4 RT-4 RT-4 | 6 ENGLEWOOD 6 ENGLEWOOD 6 GREATER GRAND CROSSING 6 GREATER GRAND CROSSING 6 GREATER GRAND CROSSING 6 GREATER GRAND CROSSING 6 AUBURN GRESHAM 6 AUBURN GRESHAM 6 GREATER GRAND CROSSING 6 AUBURN GRESHAM 6 ENGLEWOOD 6 WEST ENGLEWOOD 6 WEST ENGLEWOOD 6 GREATER GRAND CROSSING 6 ENGLEWOOD 6 GREATER GRAND CROSSING 6 GREATER GRAND CROSSING 6 ENGLEWOOD | Partially Verified Partially Verified Verified Unverified | |
| 20-21-129-024-0000 20-20-423-016-0000 20-28-213-016-0000 20-28-125-016-0000 20-28-200-001-0000 20-28-200-001-0000 20-28-206-018-0000 20-28-324-012-0000 20-28-324-012-0000 20-28-319-015-0000 20-21-306-022-0000 20-21-306-022-0000 20-21-308-010-0000 20-21-308-010-0000 20-21-308-010-0000 20-21-308-010-0000 20-21-308-010-0000 20-21-308-010-0000 20-21-318-010-0000 20-21-318-010-0000 20-21-318-010-0000 20-21-318-010-0000 20-21-318-010-0000 20-21-318-010-0000 20-21-318-010-0000 20-21-318-010-0000 20-21-318-010-0000 20-21-318-010-0000 20-21-318-010-0000 20-21-310-4042-0000 20-21-340-0000 20-21-310-0000 20-21-310-00000 20-21-310-00000 20-21-310-000000 20-21-310-000000000000000000000000000000 | 6600 S PARNELL AVE 411 W 66TH ST 7439 S STEWART AVE 7400 S STEWART AVE 7400 S STEWART AVE 7601 S LOWE AVE 7835 S LOWE AVE 7835 S LOWE AVE 7151 S PERRY AVE 7757 S LOWE AVE 6808 S EMERALD AVE 1413 W 69TH ST 6934 S RACINE AVE 6723 S UNION AVE 6839 S UNION AVE 6839 S UNION AVE 7033 S ADA ST 6748 S SANGAMON ST 6615 S STEWART AVE 6707 S STEWART AVE 6625 S PERRY AVE 6632 S PERRY AVE | Owned by City | | PD 336 RT-4 RT-4 RT-4 B3-2 RS-3 RS-3 RS-3 RS-3 RT-4 RT-4 RT-4 RT-4 RT-4 RT-4 RT-4 RT-4 | 6 ENGLEWOOD 6 ENGLEWOOD 6 ENGLEMOOD 6 GREATER GRAND CROSSING 6 GREATER GRAND CROSSING 6 GREATER GRAND CROSSING 6 GREATER GRAND CROSSING 6 AUBURN GRESHAM 6 GREATER GRAND CROSSING 6 AUBURN GRESHAM 6 ENGLEWOOD 6 WEST ENGLEWOOD 6 GREATER GRAND CROSSING | Partially Verified Partially Verified Verified Unverified | |
| 20-21-129-024-0000 20-20-423-016-0000 20-28-125-016-0000 20-28-125-016-0000 20-28-125-016-0000 20-28-309-029-0000 20-28-324-012-0000 20-28-324-012-0000 20-28-317-015-0000 20-21-306-022-0000 20-21-306-022-0000 20-21-308-0010-0000 20-21-308-0010-0000 20-21-308-0010-0000 20-21-308-0000 20-21-308-0000 20-21-308-0000 20-21-308-0000 20-21-318-010-0000 20-21-318-010-0000 20-21-318-010-0000 20-21-318-010-0000 20-21-318-010-0000 20-21-318-010-0000 20-21-318-010-0000 20-21-318-010-0000 20-21-319-0000 20-21-319-00000 20-21-319-00000 20-21-319-00000 20-21-319-00000 20-21-319-000000 20-21-307-005-00000 20-22-100-00000000000000000000000 | 6600 S PARNELL AVE 411 W 66TH ST 6951 S GREEN ST 7439 S STEWART AVE 7400 S STEWART AVE 7400 S STEWART AVE 7600 S LOWE AVE 7835 S LOWE AVE 6808 S EMERALD AVE 1413 W 69TH ST 6934 S RACINE AVE 6839 S UNION AVE 6839 S UNION AVE 6839 S UNION AVE 7033 S ADA ST 6748 S SANGAMON ST 6615 S STEWART AVE 7052 S STEWART AVE 6707 S STEWART AVE 6707 S STEWART AVE 6716 S NORMAL BLVD 7040 S PRINCETON AVE 6842 S GREEN ST 6809 S EMERALD AVE 6625 S PERRY AVE 6716 S NORMAL BLVD 7040 S PRINCETON AVE 6842 S GREEN ST 6809 S EMERALD AVE 6605 E S TST ST 7125 S HALSTED ST | Owned by City | | PD 336 RT-4 RT-4 RT-4 RT-6 RT-9 RT-9 RT-9 RT-9 RT-9 RT-9 RT-9 RT-9 | 6 ENGLEWOOD 6 ENGLEWOOD 6 GREATER GRAND CROSSING 6 GREATER GRAND CROSSING 6 GREATER GRAND CROSSING 6 GREATER GRAND CROSSING 6 AUBURN GRESHAM 6 AUBURN GRESHAM 6 GREATER GRAND CROSSING 6 AUBURN GRESHAM 6 ENGLEWOOD 6 WEST ENGLEWOOD 6 WEST ENGLEWOOD 6 GREATER GRAND CROSSING 6 ENGLEWOOD | Partially Verified Partially Verified Verified Unverified | |
| 20-21-129-024-0000 20-20-423-016-0000 20-28-213-018-0000 20-28-125-016-0000 20-28-200-001-0000 20-28-200-001-0000 20-28-324-012-0000 20-28-324-012-0000 20-28-319-015-0000 20-21-306-0022-0000 20-21-308-010-0000 20-21-308-010-0000 20-21-308-010-0000 20-21-328-036-0000 20-21-328-036-0000 20-21-328-036-0000 20-21-328-036-0000 20-21-328-036-0000 20-21-328-036-0000 20-21-328-036-0000 20-21-328-036-0000 20-21-328-036-0000 20-21-328-036-0000 20-21-328-036-0000 20-21-318-0000 20-21-318-00000 20-21-318-00000 20-21-318-00000 20-21-318-00000 20-21-318-00000 20-21-318-000000 20-21-318-0000000 20-21-318-0000000000000000000000000000000000 | 6600 S PARNELL AVE 411 W 66TH ST 7439 S STEWART AVE 7400 S STEWART AVE 7400 S STEWART AVE 7610 S S LOWE AVE 7835 S LOWE AVE 7835 S LOWE AVE 7835 S LOWE AVE 7757 S LOWE AVE 6808 S EMERALD AVE 1413 W 69TH ST 6934 S RACINE AVE 6723 S UNION AVE 6733 S UNION AVE 6733 S UNION AVE 6733 S ADA ST 6748 S SANGAMON ST 6615 S STEWART AVE 7052 S STEWART AVE 6707 S STEWART AVE 6716 S NORMAL BLVD 7040 S PRINCETON AVE 6842 S GREEN ST 6809 S EMERALD AVE 605 E 75TH ST 7125 S HALSTED ST 7125 S HALSTED ST | Owned by City | | PD 336 RT-4 RT-4 RT-4 RT-4 RT-5 RS-3 RS-3 RS-3 RS-3 RS-3 RT-4 RT-4 RT-4 RT-4 RT-4 RT-4 RT-4 RT-4 | 6 ENGLEWOOD 6 ENGLEWOOD 6 GREATER GRAND CROSSING 6 GREATER GRAND CROSSING 6 GREATER GRAND CROSSING 6 GREATER GRAND CROSSING 6 AUBURN GRESHAM 6 AUBURN GRESHAM 6 GREATER GRAND CROSSING 6 AUBURN GRESHAM 6 ENGLEWOOD 6 WEST ENGLEWOOD 6 GREATER GRAND CROSSING 6 ENGLEWOOD | Partially Verified Partially Verified Verified Unverified | |
| 20-21-129-024-0000 20-20-423-016-0000 20-28-213-016-0000 20-28-2125-016-0000 20-28-200-001-0000 20-28-200-001-0000 20-28-206-018-0000 20-28-206-018-0000 20-28-206-018-0000 20-21-306-022-0000 20-21-306-022-0000 20-21-308-0010-0000 20-21-308-010-0000 20-21-308-010-0000 20-21-308-010-0000 20-21-308-010-0000 20-21-218-010-0000 20-21-218-010-0000 20-21-218-010-0000 20-21-218-010-0000 20-21-218-010-0000 20-21-218-010-0000 20-21-218-010-0000 20-21-308-010-0000 20-21-308-010-0000 20-21-308-010-0000 20-21-308-010-0000 20-21-308-010-0000 20-21-308-010-0000 20-21-308-010-0000 20-21-308-010-0000 20-21-308-010-0000 20-21-308-010-0000 20-21-308-010-0000 20-21-308-010-00000 20-28-100-009-0000 20-28-100-009-0000 20-28-100-003-0000 | 6600 S PARNELL AVE 411 W 66TH ST 7439 S STEWART AVE 7400 S STEWART AVE 7400 S STEWART AVE 7601 S STEWART AVE 7603 S LOWE AVE 7515 S PERRY AVE 7575 S LOWE AVE 6808 S EMERALD AVE 1413 W 69TH ST 6934 S RACINE AVE 6723 S UNION AVE 6839 S UNION AVE 7633 S ADA ST 6615 S STEWART AVE 7625 S STEWART AVE 7625 S STEWART AVE 6707 S STEWART AVE 6625 S PERRY AVE 6716 S NORMAL BLVD 7040 S PRINCETON AVE 6842 S GREEN ST 6809 S EMERALD AVE 6605 S TSTEWART AVE 6715 S STEWART AVE 6716 S NORMAL BLVD 7040 S PRINCETON AVE 6842 S GREEN ST 6809 S EMERALD AVE 6715 S HALSTED ST 7125 S HALSTED ST 7125 S LOWE AVE 7100 S STEWART AVE | Owned by City | | PD 336 RT-4 RT-4 RT-4 RT-4 RT-4 RT-5 RS-3 RS-3 RS-3 RS-3 RT-4 RT-4 RT-4 RT-4 RT-4 RT-4 RT-4 RT-4 | 6 ENGLEWOOD 6 ENGLEWOOD 6 ENGLEMOOD 6 GREATER GRAND CROSSING 6 GREATER GRAND CROSSING 6 GREATER GRAND CROSSING 6 GREATER GRAND CROSSING 6 AUBURN GRESHAM 6 AUBURN GRESHAM 6 GREATER GRAND CROSSING 6 AUBURN GRESHAM 6 ENGLEWOOD 6 WEST ENGLEWOOD 6 GREATER GRAND CROSSING 6 ENGLEWOOD 6 ENGLEWOOD 6 ENGLEWOOD 6 ENGLEWOOD | Partially Verified Partially Verified Verified Unverified | 1/12/2017 |
| 20-21-129-024-0000 20-20-423-016-0000 20-28-213-016-0000 20-28-125-016-0000 20-28-200-001-0000 20-28-200-001-0000 20-28-206-018-0000 20-28-206-018-0000 20-28-306-018-0000 20-21-306-022-0000 20-20-319-006-0000 20-21-308-010-0000 20-21-308-010-0000 20-21-308-010-0000 20-21-308-010-0000 20-21-308-010-0000 20-21-308-010-0000 20-21-2140-0000 20-21-2140-0000 20-21-2140-0000 20-21-218-010-0000 20-21-218-010-0000 20-21-218-010-0000 20-21-308-010-0000 20-21-308-010-0000 20-21-308-010-0000 20-21-308-010-0000 20-21-308-010-0000 20-21-308-010-0000 20-21-308-010-0000 20-21-308-010-0000 20-21-308-010-0000 20-21-317-018-0000 20-22-31-018-0000 20-21-317-018-0000 20-21-317-018-0000 20-21-317-018-0000 20-22-31-028-0000 20-22-31-028-0000 | 6600 S PARNELL AVE 411 W 66TH ST 7439 S STEWART AVE 7400 S STEWART AVE 7400 S STEWART AVE 7601 S LOWE AVE 7835 S LOWE AVE 7835 S LOWE AVE 7835 S LOWE AVE 7835 S LOWE AVE 7836 S LOWE AVE 6808 S EMERALD AVE 1413 W 69TH ST 6934 S RACINE AVE 6723 S UNION AVE 6839 S UNION AVE 7633 S AND AST 6615 S STEWART AVE 7052 S STEWART AVE 7052 S STEWART AVE 6707 S STEWART AVE 6716 S NORMAL BLVD 7040 S PRINCETON AVE 6842 S GREEN ST 6809 S EMERALD AVE 6809 S EMERALD AVE 6809 S LOWE AVE 7100 S STEWART AVE 7125 S HALSTED ST 7125 S LOWE AVE 7100 S STEWART AVE 6842 S GREEN ST 6809 S EMERALD AVE 6858 S INDIANA AVE 6858 S INDIANA AVE 66585 S INDIANA AVE 66580 S HOLISTED ST | Owned by City | | PD 336 RT-4 RT-4 RT-4 RT-4 RT-7 RT-9 RS-3 RS-3 RS-3 RS-3 RS-3 RT-4 RT-4 RT-4 RT-4 RT-4 RT-4 RT-4 RT-4 | 6 ENGLEWOOD 6 ENGLEWOOD 6 ENGLEWOOD 6 GREATER GRAND CROSSING 6 GREATER GRAND CROSSING 6 GREATER GRAND CROSSING 6 GREATER GRAND CROSSING 6 AUBURN GRESHAM 6 AUBURN GRESHAM 6 GREATER GRAND CROSSING 6 AUBURN GRESHAM 6 ENGLEWOOD 6 WEST ENGLEWOOD 6 GREATER GRAND CROSSING 6 ENGLEWOOD 6 GREATER GRAND CROSSING 6 ENGLEWOOD 6 GREATER GRAND CROSSING 6 ENGLEWOOD 6 GREATER GRAND CROSSING 6 ENGLEWOOD | Partially Verified Partially Verified Verified Unverified | 1/12/2017 |
| 20-21-129-024-0000 20-20-423-016-0000 20-28-125-016-0000 20-28-125-016-0000 20-28-125-016-0000 20-28-309-029-0000 20-28-324-012-0000 20-28-324-012-0000 20-28-317-015-0000 20-21-306-022-0000 20-21-306-022-0000 20-21-308-000-0000 20-21-308-000-0000 20-21-308-0000 20-21-308-0000 20-21-308-0000 20-21-308-0000 20-21-308-0000 20-21-308-0000 20-21-308-0000 20-21-308-0000 20-21-308-0000 20-21-308-0000 20-21-308-0000 20-21-308-0000 20-21-308-0000 20-21-308-0000 20-21-308-0000 20-21-3109-0000 20-21-3109-0000 20-21-317-018-0000 20-21-317-018-0000 20-22-308-032-0000 20-22-308-032-0000 20-22-308-032-0000 20-22-310-20000 20-22-310-20000 20-22-3108-0000 20-22-3108-0000 20-22-3108-0000 20-22-3108-0000 20-22-3108-0000 20-22-3108-0000 20-22-3108-0000 20-22-3108-0000 20-22-3108-0000 20-22-3108-0000 20-22-3108-0000 20-28-210-000-0000 | 6600 S PARNELL AVE 411 W 66TH ST 6951 S GREEN ST 7439 S STEWART AVE 7400 S STEWART AVE 7400 S STEWART AVE 7401 S STEWART AVE 7601 S LOWE AVE 7835 S LOWE AVE 6808 S EMERALD AVE 1413 W 69TH ST 6934 S RACINE AVE 6723 S UNION AVE 6839 S UNION AVE 6839 S UNION AVE 7033 S ADA ST 6748 S SANGAMON ST 6615 S STEWART AVE 7052 S STEWART AVE 6707 S STEWART AVE 6725 S PERRY AVE 6716 S NORMAL BLVD 7040 S PRINCETON AVE 6842 S GREEN ST 6809 S EMERALD AVE 6656 E 75TH ST 7125 S HALSTED ST 7152 S LOWE AVE 7100 S STEWART AVE 544 W 70TH ST 6858 S INDIANA AVE 6630 S HALSTED ST 7221 S PRINCETON AVE | Owned by City | | PD 336 RT-4 RT-4 RT-4 RT-4 RT-6 RT-9 RT-9 RT-9 RT-9 RT-9 RT-9 RT-9 RT-9 | 6 ENGLEWOOD 6 ENGLEWOOD 6 GREATER GRAND CROSSING 6 GREATER GRAND CROSSING 6 GREATER GRAND CROSSING 6 GREATER GRAND CROSSING 6 AUBURN GRESHAM 6 AUBURN GRESHAM 6 GREATER GRAND CROSSING 6 AUBURN GRESHAM 6 ENGLEWOOD 6 WEST ENGLEWOOD 6 WEST ENGLEWOOD 6 GREATER GRAND CROSSING 6 ENGLEWOOD 6 GREATER GRAND CROSSING 6 ENGLEWOOD 6 GREATER GRAND CROSSING 6 ENGLEWOOD 6 ENGLEWOOD 6 ENGLEWOOD 6 GREATER GRAND CROSSING 6 ENGLEWOOD 6 GREATER GRAND CROSSING 6 ENGLEWOOD 6 ENGLEWOOD 6 ENGLEWOOD 6 GREATER GRAND CROSSING | Partially Verified Partially Verified Verified Unverified Verified | 1/12/2017 - 1/13/1906 - 1/19/1999 - 1/19/1999 - 1/19/1999 - 1/19/1999 - 1/19/1999 - 1/19/1999 - 1/19/1999 - 1/19/1999 - 1/19/1999 - 1/19/1999 - 1/19/1999 - 1/19/1999 - 1/19/1999 - 1/19/1999 - 1/19/1999 - 1/19/1999 - 1/19/1999 - 1/19/1999 - 1/19/1999 - 1/19/1999 - 1/19/1999 - 1/19/1999 - 1/19/1999 - 1/19/1999 - 1/19/1999 - 1/19/1999 - 1/19/1999 - 1/19/1999 - 1/19/1999 - 1/19/1999 - 1/19/1999 - 1/19/1999 - 1/19/1999 - 1/19/1999 - 1/19/1999 - 1/19/1999 - 1/19/1999 - 1/19/1999 - 1/19/1999 - 1/19/1999 - 1/19/1999 - 1/19/1999 - 1/19/1999 - 1/19/1999 - 1/19/1999 - 1/19/1999 - 1/19/1999 - 1/19/1999 - 1/19/1999 - 1/19/1999 - 1/19/1999 - 1/19/1999 - 1/19/1999 - 1/19/1999 - 1/19/1999 - 1/19/1999 - 1/19/1999 - 1/19/1999 - 1/19/1999 - 1/19/1999 - 1/19/1999 - 1/19/1999 - 1/19/1999 - 1/19/1999 - 1/19/1999 - 1/19/1999 - 1/19/1999 - 1/19/1999 - 1/19/1999 - 1/19/1999 - 1/19/1999 - 1/19/1999 - 1/19/1999 - 1/19/1999 - 1/19/1999 - 1/19/1999 - 1/19/1999 - 1/19/1999 - 1/19/1999 - 1/19/1999 - 1/19/1999 - 1/19/1999 - 1/19/1999 - 1/19/1999 - 1/19/1999 - 1/19/1999 - 1/19/1999 - 1/19/1999 - 1/19/1999 - 1/19/1999 - 1/19/1999 - 1/19/1999 - 1/19/1999 - 1/19/1999 - 1/19/1999 - 1/19/1999 - 1/19/1999 - 1/19/1999 - 1/19/1999 - 1/19/1999 - 1/19/1999 - 1/19/1999 - 1/19/1999 - 1/19/1999 - 1/19/19/1999 - 1/19/19/1999 - 1/19/19/1999 - 1/19/19/1999 - 1/19/19/1999 - 1/19/19/1999 - 1/19/19/1999 - 1/19/19/1999 - 1/19/19/1999 - 1/19/19/1999 - 1/19/19/1999 - 1/19/19/1999 - 1/19/19/19/19/19/19/19/19/19/19/19/19/19 |
| 20-21-129-024-0000 20-20-423-016-0000 20-28-213-016-0000 20-28-2125-016-0000 20-28-200-001-0000 20-28-200-001-0000 20-28-324-012-0000 20-28-324-012-0000 20-28-319-006-0000 20-21-306-0022-0000 20-21-308-010-0000 20-21-308-010-0000 20-21-308-010-0000 20-21-308-010-0000 20-21-328-036-0000 20-21-328-036-0000 20-21-328-036-0000 20-21-328-036-0000 20-21-328-036-0000 20-21-328-036-0000 20-21-328-036-0000 20-21-328-036-0000 20-21-328-036-0000 20-21-328-036-0000 20-21-328-036-0000 20-21-318-010-0000 20-21-318-010-0000 20-21-318-010-0000 20-21-318-010-0000 20-21-318-010-0000 20-21-318-010-0000 20-28-107-023-0000 20-28-107-023-0000 20-22-318-023-0000 20-22-310-203-0000 20-28-107-023-0000 20-28-107-023-0000 20-28-107-023-0000 20-28-107-023-0000 20-28-107-003-0000 20-28-107-003-0000 20-28-107-003-0000 20-28-107-003-0000 20-28-107-003-0000 20-28-107-007-0000 20-28-107-007-0000 20-28-107-007-0000 | 6600 S PARNELL AVE 411 W 66TH ST 7439 S STEWART AVE 7400 S STEWART AVE 7400 S STEWART AVE 7501 S STEWART AVE 7501 S STEWART AVE 7502 S LOWE AVE 7515 PERRY AVE 7575 S LOWE AVE 7575 S LOWE AVE 6808 S EMERALD AVE 1413 W 69TH ST 6934 S RACINE AVE 6723 S UNION AVE 6839 S UNION AVE 7633 S LOWE AVE 6733 S LOWE AVE 6733 S S LOWE AVE 6734 S SANGAMON ST 6615 S STEWART AVE 6705 S STEWART AVE 6707 S STEWART AVE 6707 S STEWART AVE 6625 S PERRY AVE 6716 S NORMAL BLVD 7040 S PRINCETON AVE 6842 S GREEN ST 6809 S EMERALD AVE 605 E 75TH ST 7125 S LOWE AVE 7100 S STEWART AVE 6630 S S HALSTED ST 7152 S LOWE AVE 7100 S STEWART AVE 6630 S S HALSTED ST 7152 S LOWE AVE 7100 S STEWART AVE 6630 S S HALSTED ST 71221 S PRINCETON AVE 6630 S INDIANA AVE 6630 S HALSTED ST 7221 S PRINCETON AVE | Owned by City | | PD 336 RT-4 RT-4 RT-4 RT-4 RT-7 RT-9 RT-9 RT-9 RT-9 RT-9 RT-9 RT-9 RT-9 | 6 ENGLEWOOD 6 ENGLEWOOD 6 GREATER GRAND CROSSING 6 GREATER GRAND CROSSING 6 GREATER GRAND CROSSING 6 GREATER GRAND CROSSING 6 AUBURN GRESHAM 6 AUBURN GRESHAM 6 GREATER GRAND CROSSING 6 AUBURN GRESHAM 6 ENGLEWOOD 6 WEST ENGLEWOOD 6 GREATER GRAND CROSSING 6 ENGLEWOOD 6 GREATER GRAND CROSSING 6 ENGLEWOOD 6 ENGLEWOOD 6 GREATER GRAND CROSSING 6 ENGLEWOOD 6 GREATER GRAND CROSSING 6 ENGLEWOOD 6 GREATER GRAND CROSSING 6 ENGLEWOOD 6 GREATER GRAND CROSSING 6 GREATER GRAND CROSSING 6 GREATER GRAND CROSSING 6 GREATER GRAND CROSSING | Partially Verified Partially Verified Verified Unverified | 1/12/2017 - 1/12/2017 - 1/12/2017 - 3/19/1991 - 11/15/2011 - 1/3/1906 - 1/19/1999 - 1/19/1999 - 9/24/1963 - |
| 20-21-129-024-0000 20-20-423-016-0000 20-28-213-018-0000 20-28-125-016-0000 20-28-200-001-0000 20-28-309-029-0000 20-28-324-012-0000 20-28-324-012-0000 20-28-317-015-0000 20-21-306-0022-0000 20-21-306-0022-0000 20-21-308-006-0000 20-21-308-006-0000 20-21-308-006-0000 20-21-308-006-0000 20-21-308-006-0000 20-21-328-010-0000 20-21-328-010-0000 20-21-328-010-0000 20-21-328-0000 20-21-328-0000 20-21-304-0001 20-21-304-0000 20-21-304-0000 20-21-304-0000 20-21-307-005-0000 20-21-307-005-0000 20-21-317-018-0000 20-21-317-018-0000 20-21-317-018-0000 20-28-107-023-0000 20-28-107-023-0000 20-28-210-003-0000 20-28-210-0000 20-28-210-0000 20-28-210-0000 20-28-210-0000 20-28-210-0000 20-28-210-0000 20-28-210-0000 20-28-210-0000 20-28-210-0000 20-28-210-0000 20-28-210-00000 20-28-210-00000 20-28-210-0000000 20-28-210-000000000000000000000000000000 | 6600 S PARNELL AVE 411 W 66TH ST 7439 S STEWART AVE 7400 S STEWART AVE 7400 S STEWART AVE 7401 S STEWART AVE 7640 S LOWE AVE 7535 S LOWE AVE 7535 S LOWE AVE 7535 S LOWE AVE 7535 S LOWE AVE 6808 S EMERALD AVE 1413 W 69TH ST 6934 S RACINE AVE 6723 S UNION AVE 6839 S UNION AVE 7633 S SANGAMON ST 6615 S STEWART AVE 7052 S STEWART AVE 7052 S STEWART AVE 6707 S STEWART AVE 6625 S PERRY AVE 6716 S NORMAL BLUD 7040 S PRINCETON AVE 6842 S GREEN ST 6809 S EMERALD AVE 6842 S GREEN ST 7125 S LOWE AVE 7100 S STEWART AVE 544 W 70TH ST 6858 S INDIANA AVE 6630 S HALSTED ST 7221 S PRINCETON AVE 6690S S PERRY AVE 527 W 66TH ST | Owned by City | | PD 336 RT-4 RT-4 RT-4 RT-4 RT-6 RT-9 RT-9 RT-9 RT-9 RT-9 RT-9 RT-9 RT-9 | 6 ENGLEWOOD 6 ENGLEWOOD 6 ENGLEWOOD 6 GREATER GRAND CROSSING 6 GREATER GRAND CROSSING 6 GREATER GRAND CROSSING 6 GREATER GRAND CROSSING 6 AUBURN GRESHAM 6 AUBURN GRESHAM 6 ENGLEWOOD 6 WEST ENGLEWOOD 6 WEST ENGLEWOOD 6 WEST ENGLEWOOD 6 GREATER GRAND CROSSING | Partially Verified Partially Verified Verified Unverified Verified | 1/12/2017 |
| 20-21-129-024-0000 20-20-423-016-0000 20-28-125-016-0000 20-28-125-016-0000 20-28-200-001-0000 20-28-320-001-0000 20-28-324-012-0000 20-28-324-012-0000 20-28-317-015-0000 20-21-306-0022-0000 20-21-306-0022-0000 20-21-308-000-0000 20-21-308-006-0000 20-21-308-006-0000 20-21-308-006-0000 20-21-308-006-0000 20-21-308-006-0000 20-21-308-006-0000 20-21-308-006-0000 20-21-308-006-0000 20-21-308-006-0000 20-21-308-006-0000 20-21-308-006-0000 20-21-308-006-0000 20-21-308-006-0000 20-21-307-005-0000 20-21-3107-005-0000 20-28-100-009-0000 20-28-107-023-0000 20-28-117-018-0000 20-22-310-28-0000 20-28-117-018-0000 20-28-117-018-0000 20-28-110-007-0000 20-28-110-007-0000 20-28-110-007-0000 20-28-110-007-0000 20-28-110-007-0000 20-28-110-007-0000 20-28-110-007-0000 20-28-110-007-0000 20-28-110-007-0000 20-28-110-007-0000 20-28-110-00000 20-28-110-007-0000 20-28-219-017-00000 20-28-219-017-00000 20-28-219-017-0000 | 6600 S PARNELL AVE 411 W 66TH ST 6951 S GREEN ST 7439 S STEWART AVE 7400 S STEWART AVE 7400 S STEWART AVE 7401 S STEWART AVE 7601 S LOWE AVE 7835 S LOWE AVE 6808 S EMERALD AVE 1413 W 69TH ST 6934 S RACINE AVE 6723 S UNION AVE 6839 S UNION AVE 6839 S UNION AVE 7033 S ADA ST 6748 S SANGAMON ST 6615 S STEWART AVE 7052 S STEWART AVE 6725 S PERRY AVE 6716 S NORMAL BLVD 7040 S PRINCETON AVE 6842 S GREEN ST 6809 S EMERALD AVE 6605 E 75TH ST 7125 S HALSTED ST 7125 S HALSTED ST 7152 S LOWE AVE 7400 S PERRY AVE 6544 W 70TH ST 6858 S INDIANA AVE 6630 S HALSTED ST 7221 S PRINCETON AVE 6630 S PARST AVE 6630 S HALSTED ST 7221 S PRINCETON AVE 6630 S HALSTED ST 7221 S PRINCETON AVE 6630 S PERRY AVE 6630 S PERRY AVE 6705 S PERRY AVE | Owned by City | | PD 336 RT-4 RT-4 RT-4 RT-4 RT-6 RT-9 RT-9 RT-9 RT-9 RT-9 RT-9 RT-9 RT-9 | 6 ENGLEWOOD 6 ENGLEWOOD 6 GREATER GRAND CROSSING 6 GREATER GRAND CROSSING 6 GREATER GRAND CROSSING 6 GREATER GRAND CROSSING 6 AUBURN GRESHAM 6 AUBURN GRESHAM 6 GREATER GRAND CROSSING 6 AUBURN GRESHAM 6 ENGLEWOOD 6 WEST ENGLEWOOD 6 WEST ENGLEWOOD 6 GREATER GRAND CROSSING 6 ENGLEWOOD 6 GREATER GRAND CROSSING | Partially Verified Partially Verified Verified Unverified Verified | 1/12/2017 |
| 20-21-129-024-0000 20-20-423-016-0000 20-28-213-016-0000 20-28-125-016-0000 20-28-200-001-0000 20-28-200-001-0000 20-28-324-012-0000 20-28-324-012-0000 20-28-319-015-0000 20-21-306-022-0000 20-21-308-010-0000 20-21-308-010-0000 20-21-308-010-0000 20-21-308-010-0000 20-21-328-036-0000 20-21-328-036-0000 20-21-328-036-0000 20-21-328-036-0000 20-21-400-0010-0000 20-21-400-0010-0000 20-21-400-0010-0000 20-21-400-0010-0000 20-21-310-0000 20-21-310-0000 20-21-310-0000 20-21-310-0000 20-21-310-0000 20-21-310-0000 20-21-317-018-0000 20-28-107-023-0000 20-28-107-023-0000 20-28-107-023-0000 20-28-110-203-0000 20-28-110-203-0000 20-28-110-203-0000 20-28-110-203-0000 20-28-110-203-0000 20-28-110-203-0000 20-28-110-203-0000 20-28-110-20000 20-28-110-20000 20-28-110-00000 20-28-110-00000 20-28-110-00000 20-28-110-00000 20-28-110-00000 20-28-110-00000 20-28-110-00000 20-28-110-00000 20-28-110-00000 20-28-110-00000 20-28-110-00000 20-28-110-00000 20-28-110-00000 20-28-110-00000 20-28-110-00000 20-28-110-00000 20-28-110-00000 20-28-110-00000 20-28-110-00000 20-28-110-00000 20-28-110-00000 20-28-110-00000 20-28-110-00000 20-28-110-00000 20-28-110-00000 20-28-110-00000 20-28-110-00000 20-28-110-00000 20-28-110-00000 | 6600 S PARNELL AVE 411 W 66TH ST 7439 S STEWART AVE 7400 S STEWART AVE 7400 S STEWART AVE 7501 S STEWART AVE 7603 S LOWE AVE 7835 S LOWE AVE 7575 S LOWE AVE 7575 S LOWE AVE 6808 S EMERALD AVE 1413 W 69TH ST 6934 S RACINE AVE 6723 S UNION AVE 6839 S UNION AVE 6839 S UNION AVE 6839 S UNION AVE 6839 S UNION AVE 6733 S S STEWART AVE 6707 S STEWART AVE 6716 S NORMAL BLVD 7040 S PRINCETON AVE 6842 S GREEN ST 6809 S EMERALD AVE 6809 S EMERALD AVE 6755 S HALSTED ST 7125 S LOWE AVE 7100 S STEWART AVE 6630 S S HALSTED ST 7125 S LOWE AVE 7100 S STEWART AVE 6630 S HALSTED ST 7121 S PRINCETON AVE 6638 S INDIANA AVE 6630 S INDIANA AVE 6630 S INDIANA AVE 6630 S INDIANA AVE 6630 S HALSTED ST 7121 S PRINCETON AVE 6630 S INDIANA AVE 6630 S HALSTED ST 7221 S PRINCETON AVE 6630 S HALSTED ST 7221 S PRINCETON AVE 6630 S PRERY AVE 527 W 66TH ST 7351 S YALE AVE 6948 S PEORIA ST | Owned by City | | PD 336 RT-4 RT-4 RT-4 RT-4 RT-7 RT-9 RT-9 RT-9 RT-9 RT-9 RT-9 RT-9 RT-9 | 6 ENGLEWOOD 6 ENGLEWOOD 6 GREATER GRAND CROSSING 6 GREATER GRAND CROSSING 6 GREATER GRAND CROSSING 6 GREATER GRAND CROSSING 6 AUBURN GRESHAM 6 AUBURN GRESHAM 6 GREATER GRAND CROSSING 6 AUBURN GRESHAM 6 ENGLEWOOD 6 WEST ENGLEWOOD 6 GREATER GRAND CROSSING 6 ENGLEWOOD 6 GREATER GRAND CROSSING 6 ENGLEWOOD 6 ENGLEWOOD 6 GREATER GRAND CROSSING 6 ENGLEWOOD 6 ENGLEWOOD 6 GREATER GRAND CROSSING 6 ENGLEWOOD 6 GREATER GRAND CROSSING 6 GREATER GRAND CROSSING 6 ENGLEWOOD | Partially Verified Partially Verified Verified Unverified Verified | 1/12/2017 |
| 20-21-129-024-0000 20-20-423-016-0000 20-28-125-016-0000 20-28-125-016-0000 20-28-200-001-0000 20-28-320-001-0000 20-28-324-012-0000 20-28-324-012-0000 20-28-317-015-0000 20-21-306-0022-0000 20-21-306-0022-0000 20-21-308-000-0000 20-21-308-006-0000 20-21-308-006-0000 20-21-308-006-0000 20-21-308-006-0000 20-21-308-006-0000 20-21-308-006-0000 20-21-308-006-0000 20-21-308-006-0000 20-21-308-006-0000 20-21-308-006-0000 20-21-308-006-0000 20-21-308-006-0000 20-21-308-006-0000 20-21-307-005-0000 20-21-3107-005-0000 20-28-100-009-0000 20-28-107-023-0000 20-28-117-018-0000 20-22-310-28-0000 20-28-117-018-0000 20-28-117-018-0000 20-28-110-007-0000 20-28-110-007-0000 20-28-110-007-0000 20-28-110-007-0000 20-28-110-007-0000 20-28-110-007-0000 20-28-110-007-0000 20-28-110-007-0000 20-28-110-007-0000 20-28-110-007-0000 20-28-110-00000 20-28-110-007-0000 20-28-219-017-00000 20-28-219-017-00000 20-28-219-017-0000 | 6600 S PARNELL AVE 411 W 66TH ST 6951 S GREEN ST 7439 S STEWART AVE 7400 S STEWART AVE 7400 S STEWART AVE 7401 S STEWART AVE 7601 S LOWE AVE 7835 S LOWE AVE 6808 S EMERALD AVE 1413 W 69TH ST 6934 S RACINE AVE 6723 S UNION AVE 6839 S UNION AVE 6839 S UNION AVE 7033 S ADA ST 6748 S SANGAMON ST 6615 S STEWART AVE 7052 S STEWART AVE 6725 S PERRY AVE 6716 S NORMAL BLVD 7040 S PRINCETON AVE 6842 S GREEN ST 6809 S EMERALD AVE 6605 E 75TH ST 7125 S HALSTED ST 7125 S HALSTED ST 7152 S LOWE AVE 7400 S PERRY AVE 6544 W 70TH ST 6858 S INDIANA AVE 6630 S HALSTED ST 7221 S PRINCETON AVE 6630 S PARST AVE 6630 S HALSTED ST 7221 S PRINCETON AVE 6630 S HALSTED ST 7221 S PRINCETON AVE 6630 S PERRY AVE 6630 S PERRY AVE 6705 S PERRY AVE | Owned by City | | PD 336 RT-4 RT-4 RT-4 RT-4 RT-6 RT-9 RT-9 RT-9 RT-9 RT-9 RT-9 RT-9 RT-9 | 6 ENGLEWOOD 6 ENGLEWOOD 6 GREATER GRAND CROSSING 6 GREATER GRAND CROSSING 6 GREATER GRAND CROSSING 6 GREATER GRAND CROSSING 6 AUBURN GRESHAM 6 AUBURN GRESHAM 6 GREATER GRAND CROSSING 6 AUBURN GRESHAM 6 ENGLEWOOD 6 WEST ENGLEWOOD 6 WEST ENGLEWOOD 6 GREATER GRAND CROSSING 6 ENGLEWOOD 6 GREATER GRAND CROSSING | Partially Verified Partially Verified Verified Unverified Verified | 1/12/2017 |

| 20-29-209-004-0000 | 7207 S MAY ST | Owned by City | - | RT-4 | 6 ENGLEWOOD | Unverified | - |
|--------------------|--------------------------|---------------|---|------|--------------------------|--------------------|--------------|
| 20-27-205-016-0000 | 7151 S CHAMPLAIN AVE | Owned by City | - | RS-3 | 6 GREATER GRAND CROSSING | Unverified | |
| 20-28-310-014-0000 | 7645 S LOWE AVE | Owned by City | - | RS-3 | 6 AUBURN GRESHAM | Unverified | - |
| 20-28-310-015-0000 | 7647 S LOWE AVE | Owned by City | - | RT-4 | 6 AUBURN GRESHAM | Unverified | _ |
| 20-27-214-013-0000 | 7233 S LANGLEY AVE | Owned by City | _ | RS-3 | 6 GREATER GRAND CROSSING | Verified | 4/1/2008 - |
| 20-28-205-002-0000 | 7155 S VINCENNES AVE | Owned by City | _ | C1-2 | 6 GREATER GRAND CROSSING | Unverified | |
| 20-29-104-018-0000 | 1237 W 71ST ST | | | RS-3 | 6 WEST ENGLEWOOD | Unverified | |
| | | Owned by City | - | | | | - |
| 20-28-317-014-0000 | 7753 S LOWE AVE | Owned by City | - | RT-4 | 6 AUBURN GRESHAM | Unverified | - |
| 20-29-114-049-0000 | 7202 S RACINE AVE | Owned by City | - | B1-1 | 6 WEST ENGLEWOOD | Unverified | - |
| 20-21-319-003-0000 | 6909 S NORMAL BLVD | Owned by City | - | B3-2 | 6 ENGLEWOOD | Unverified | - |
| 20-34-303-039-0000 | 8338 S PRAIRIE AVE | Owned by City | - | RS-2 | 6 CHATHAM | Verified | 7/19/2017 - |
| 20-20-323-025-0000 | 6930 S RACINE AVE | Owned by City | - | B1-1 | 6 WEST ENGLEWOOD | Unverified | - |
| 20-21-310-028-0000 | 6822 S NORMAL BLVD | Owned by City | - | RT-4 | 6 ENGLEWOOD | Unverified | - |
| 20-20-430-027-0000 | 7044 S GREEN ST | Owned by City | _ | RT-4 | 6 ENGLEWOOD | Unverified | - |
| 20-21-218-020-0000 | 102 W MARQUETTE RD | Owned by City | _ | RS-3 | 6 GREATER GRAND CROSSING | Unverified | |
| 20-20-407-042-0000 | 6754 S HALSTED ST | | | B3-2 | 6 ENGLEWOOD | Unverified | |
| | | Owned by City | - | | | | |
| 20-22-315-002-0000 | 6905 S INDIANA AVE | Owned by City | - | B3-1 | 6 GREATER GRAND CROSSING | Unverified | - |
| 20-21-303-012-0000 | 6656 S PARNELL AVE | Owned by City | - | RT-4 | 6 ENGLEWOOD | Unverified | - |
| 20-21-304-012-0000 | 6747 S PARNELL AVE | Owned by City | - | RT-4 | 6 ENGLEWOOD | Unverified | - |
| 20-27-214-031-0000 | 7226 S EVANS AVE | Owned by City | - | RS-3 | 6 GREATER GRAND CROSSING | Unverified | - |
| 20-27-215-038-0000 | 7258 S COTTAGE GROVE AVE | Owned by City | - | C1-2 | 6 GREATER GRAND CROSSING | Unverified | - |
| 20-22-421-011-0000 | 7027 S EBERHART AVE | Owned by City | - | RS-3 | 6 GREATER GRAND CROSSING | Unverified | - |
| 20-21-425-004-0000 | 7009 S VINCENNES AVE | Owned by City | _ | RS-3 | 6 GREATER GRAND CROSSING | Unverified | - |
| 20-28-100-010-0000 | 7127 S HALSTED ST | Owned by City | _ | B1-2 | 6 ENGLEWOOD | Unverified | |
| 20-20-229-040-0000 | 908 W MARQUETTE RD | | | RS-3 | 6 ENGLEWOOD | Unverified | |
| | | Owned by City | - | | | | |
| 20-20-231-031-0000 | 6638 S HALSTED ST | Owned by City | - | B3-2 | 6 ENGLEWOOD | Unverified | - |
| 20-20-228-012-0000 | 6631 S MORGAN ST | Owned by City | - | RS-3 | 6 ENGLEWOOD | Unverified | - |
| 20-20-220-033-0000 | 6520 S SANGAMON ST | Owned by City | - | RS-3 | 6 ENGLEWOOD | Unverified | - |
| 20-20-222-027-0000 | 6512 S GREEN ST | Owned by City | - | RS-3 | 6 ENGLEWOOD | Unverified | - |
| 20-20-221-001-0000 | 6501 S SANGAMON ST | Owned by City | - | RS-3 | 6 ENGLEWOOD | Unverified | |
| 20-20-218-007-0000 | 6515 S ABERDEEN ST | Owned by City | - | RS-3 | 6 ENGLEWOOD | Verified | 6/12/2000 - |
| 20-21-321-001-0000 | 7003 S HALSTED ST | Owned by City | | B1-2 | 6 ENGLEWOOD | Verified | 8/4/1976 - |
| 20-21-321-001-0000 | 529 W 66TH PL | Owned by City | - | RT-4 | 6 ENGLEWOOD | Partially Verified | 8/4/13/0 |
| | | | - | | | | |
| 20-28-109-039-0000 | 7248 S UNION AVE | Owned by City | - | RS-3 | 6 ENGLEWOOD | Verified | 10/10/2007 - |
| 20-28-208-019-0000 | 7200 S HARVARD AVE | Owned by City | - | RT-4 | 6 GREATER GRAND CROSSING | Verified | 5/18/1995 - |
| 20-20-219-029-0000 | 6518 S MORGAN ST | Owned by City | - | RS-3 | 6 ENGLEWOOD | Unverified | - |
| 20-21-321-026-0000 | 7022 S EMERALD AVE | Owned by City | - | RS-3 | 6 ENGLEWOOD | Verified | 3/6/2018 - |
| 20-28-223-015-0000 | 7447 S STEWART AVE | Owned by City | - | B3-2 | 6 GREATER GRAND CROSSING | Unverified | - |
| 20-28-108-022-0000 | 7202 S EMERALD AVE | Owned by City | _ | RS-3 | 6 ENGLEWOOD | Unverified | - |
| 20-28-123-001-0000 | 7401 S PARNELL AVE | Owned by City | _ | RS-3 | 6 ENGLEWOOD | Unverified | |
| | | | | | | Unverified | |
| 20-28-123-006-0000 | 7421 S PARNELL AVE | Owned by City | - | RS-3 | 6 ENGLEWOOD | | - |
| 20-28-123-013-0000 | 7449 S PARNELL AVE | Owned by City | - | RS-3 | 6 ENGLEWOOD | Unverified | - |
| 20-27-205-022-0000 | 7116 S LANGLEY AVE | Owned by City | - | RS-3 | 6 GREATER GRAND CROSSING | Unverified | - |
| 20-28-209-007-0000 | 7225 S HARVARD AVE | Owned by City | - | RM-5 | 6 GREATER GRAND CROSSING | Unverified | - |
| 20-21-319-035-0000 | 6952 S EGGLESTON AVE | Owned by City | - | RT-4 | 6 ENGLEWOOD | Unverified | - |
| 20-21-308-029-0000 | 6850 S LOWE AVE | Owned by City | - | RT-4 | 6 ENGLEWOOD | Unverified | - |
| 20-21-327-004-0000 | 7013 S NORMAL BLVD | Owned by City | - | RT-4 | 6 ENGLEWOOD | Unverified | _ |
| 20-21-327-030-0000 | 7038 S EGGLESTON AVE | Owned by City | _ | RT-4 | 6 ENGLEWOOD | Unverified | _ |
| 20-21-301-029-0000 | 714 W 68TH ST | Owned by City | _ | RT-4 | 6 ENGLEWOOD | Unverified | |
| | | | | | | | |
| 20-20-406-036-0000 | 6736 S GREEN ST | Owned by City | - | RS-3 | 6 ENGLEWOOD | Unverified | - |
| 20-20-413-026-0000 | 6808 S PEORIA ST | Owned by City | - | RS-3 | 6 ENGLEWOOD | Unverified | - |
| 20-21-306-025-0000 | 6814 S EMERALD AVE | Owned by City | - | RT-4 | 6 ENGLEWOOD | Unverified | - |
| 20-21-421-002-0000 | 7029 S PRINCETON AVE | Owned by City | - | RT-4 | 6 GREATER GRAND CROSSING | Unverified | - |
| 20-21-307-026-0000 | 6830 S UNION AVE | Owned by City | - | RT-4 | 6 ENGLEWOOD | Unverified | - |
| 20-21-307-032-0000 | 700 W 69TH ST | Owned by City | - | B3-2 | 6 ENGLEWOOD | Unverified | - |
| 20-20-416-026-0000 | 6930 S MAY ST | Owned by City | _ | RS-3 | 6 ENGLEWOOD | Unverified | - |
| 20-20-416-034-0000 | 6956 S MAY ST | Owned by City | _ | RS-3 | 6 ENGLEWOOD | Unverified | _ |
| 20-21-422-026-0000 | 7050 S WENTWORTH AVE | Owned by City | _ | RT-4 | 6 GREATER GRAND CROSSING | Unverified | |
| 20-20-227-022-0000 | 6610 S MORGAN ST | Owned by City | | RS-3 | 6 ENGLEWOOD | Unverified | |
| | | | | | | | |
| 20-27-231-023-0000 | 7428 S COTTAGE GROVE AVE | Owned by City | - | B3-2 | 6 GREATER GRAND CROSSING | Unverified | - |
| 20-21-424-014-0000 | 7016 S VINCENNES AVE | Owned by City | - | B1-1 | 6 GREATER GRAND CROSSING | Unverified | - |
| 20-27-403-002-0000 | 537 E 75TH ST | Owned by City | - | B1-1 | 6 GREATER GRAND CROSSING | Unverified | - |
| 20-27-427-046-0000 | 544 E 79TH ST | Owned by City | - | B3-2 | 6 GREATER GRAND CROSSING | Unverified | - |
| 20-27-427-018-0000 | 7845 S RHODES AVE | Owned by City | - | RS-2 | 6 GREATER GRAND CROSSING | Verified | 2/1/1995 - |
| 20-21-313-013-0000 | 6937 S HALSTED ST | Owned by City | - | B1-2 | 6 ENGLEWOOD | Unverified | - |
| 20-21-124-028-0000 | 710 W MARQUETTE RD | Owned by City | _ | RT-4 | 6 ENGLEWOOD | Unverified | - |
| 20-21-125-034-0000 | 6636 S LOWE AVE | Owned by City | _ | RT-4 | 6 ENGLEWOOD | Unverified | |
| 20-20-231-029-0000 | 6632 S HALSTED ST | Owned by City | _ | B3-2 | 6 ENGLEWOOD | Unverified | _ |
| | | | - | | | | |
| 20-21-126-032-0000 | 6634 S PARNELL AVE | Owned by City | - | RT-4 | 6 ENGLEWOOD | Unverified | - |
| 20-21-126-030-0000 | 6632 S PARNELL AVE | Owned by City | - | RT-4 | 6 ENGLEWOOD | Unverified | - |
| 20-21-125-005-0000 | 659 W 66TH ST | Owned by City | - | RT-4 | 6 ENGLEWOOD | Unverified | |
| 20-28-105-001-0000 | 7107 S PARNELL AVE | Owned by City | Υ | RT-4 | 6 ENGLEWOOD | Partially Verified | - |
| 20-27-212-001-0000 | 7201 S ST LAWRENCE AVE | Owned by City | - | RS-3 | 6 GREATER GRAND CROSSING | Verified | 10/16/2000 - |
| 20-28-104-012-0000 | 7150 S PARNELL AVE | Owned by City | - | M1-2 | 6 ENGLEWOOD | Verified | 1/28/1999 - |
| 20-20-426-021-0000 | 1033 W 70TH ST | Owned by City | - | RS-3 | 6 ENGLEWOOD | Verified | 7/19/2007 - |
| 20-21-126-027-0000 | 6620 S PARNELL AVE | Owned by City | - | RT-4 | 6 ENGLEWOOD | Partially Verified | |
| 20-28-217-023-0000 | 7336 S PRINCETON AVE | Owned by City | _ | RT-4 | 6 GREATER GRAND CROSSING | Unverified | _ |
| 20-28-301-031-0000 | 7546 S UNION AVE | | - | RS-3 | 6 ENGLEWOOD | Unverified | - |
| | | Owned by City | - | | | | |
| 20-28-110-002-0000 | 7207 S UNION AVE | Owned by City | - | RS-3 | 6 ENGLEWOOD | Unverified | - |
| 20-28-110-018-0000 | 7251 S UNION AVE | Owned by City | - | RS-3 | 6 ENGLEWOOD | Unverified | - |
| 20-28-116-001-0000 | 7303 S LOWE AVE | Owned by City | - | RS-3 | 6 ENGLEWOOD | Unverified | - |
| 20-28-202-004-0000 | 7109 S PRINCETON AVE | Owned by City | - | RT-4 | 6 GREATER GRAND CROSSING | Unverified | - |
| 20-28-308-011-0000 | 7643 S EMERALD AVE | Owned by City | _ | RS-3 | 6 AUBURN GRESHAM | Unverified | - |
| 20-27-205-025-0000 | 7122 S LANGLEY AVE | Owned by City | | RS-3 | 6 GREATER GRAND CROSSING | Unverified | _ |
| 20-27-203-023-0000 | 7141 S LANGLEY AVE | Owned by City | - | RS-3 | 6 GREATER GRAND CROSSING | Unverified | |
| | | | | | | | - |
| 20-27-206-012-0000 | 7153 S LANGLEY AVE | Owned by City | - | RS-3 | 6 GREATER GRAND CROSSING | Unverified | - |
| 20-28-324-011-0000 | 7833 S LOWE AVE | Owned by City | - | RS-3 | 6 AUBURN GRESHAM | Unverified | - |
| 20-27-214-001-0000 | 7201 S LANGLEY AVE | Owned by City | - | RS-3 | 6 GREATER GRAND CROSSING | Unverified | |
| 20-28-206-013-0000 | 7139 S PERRY AVE | Owned by City | - | RS-3 | 6 GREATER GRAND CROSSING | Unverified | - |
| 20-28-210-029-0000 | 7254 S YALE AVE | Owned by City | - | RT-4 | 6 GREATER GRAND CROSSING | Unverified | |
| 20-20-405-002-0000 | 6705 S SANGAMON ST | Owned by City | - | RS-3 | 6 ENGLEWOOD | Unverified | - |
| 20-21-324-031-0000 | 7032 S WALLACE ST | Owned by City | | RS-3 | 6 ENGLEWOOD | Unverified | _ |
| 20-20-319-007-0000 | 1411 W 69TH ST | Owned by City | _ | RS-3 | 6 WEST ENGLEWOOD | Unverified | - |
| 20-21-308-027-0000 | 6848 S LOWE AVE | Owned by City | _ | RT-4 | 6 ENGLEWOOD | Unverified | _ |
| | | | - | B3-2 | | | |
| 20-21-308-028-0000 | 622 W 69TH ST | Owned by City | - | | 6 ENGLEWOOD | Unverified | |
| 20-21-310-031-0000 | 6830 S NORMAL BLVD | Owned by City | - | RT-4 | 6 ENGLEWOOD | Unverified | - |
| 20-21-315-026-0000 | 6902 S LOWE AVE | Owned by City | - | B3-2 | 6 ENGLEWOOD | Unverified | - |
| 20-21-302-016-0000 | 6747 S UNION AVE | Owned by City | - | RT-4 | 6 ENGLEWOOD | Unverified | - |
| 20-20-407-038-0000 | 6742 S HALSTED ST | Owned by City | - | B3-2 | 6 ENGLEWOOD | Unverified | - |
| 20-20-407-039-0000 | 6746 S HALSTED ST | Owned by City | - | B3-2 | 6 ENGLEWOOD | Unverified | |
| 20-20-407-041-0000 | 6752 S HALSTED ST | Owned by City | - | B3-2 | 6 ENGLEWOOD | Unverified | - |
| | | | | | | | |
| | | | | | | | |

| 20-20-413-021-0000 | 918 W 69TH ST | Owned by City | - | RS-3 | 6 ENGLEWOOD | Unverified | - |
|------------------------------------------|------------------------------------------------|--------------------------------|---|--------------|------------------------------------------------------|----------------------------------|--------------|
| 20-21-420-030-0000 | 7046 S PRINCETON AVE | Owned by City | - | RT-4 | 6 GREATER GRAND CROSSING | Unverified | - |
| 20-20-415-022-0000 | 6855 S GREEN ST | Owned by City | - | RS-3 | 6 ENGLEWOOD | Unverified | - |
| 20-20-419-002-0000 20-27-215-020-0000 | 1023 W 69TH ST 7208 S COTTAGE GROVE AVE | Owned by City | - | RS-3 M1-2 | 6 ENGLEWOOD 6 GREATER GRAND CROSSING | Unverified Unverified | |
| | | Owned by City | - | | | | |
| 20-27-215-021-0000 20-27-221-039-0000 | 7212 S COTTAGE GROVE AVE 7348 S LANGLEY AVE | Owned by City Owned by City | - | C1-2 RS-3 | 6 GREATER GRAND CROSSING 6 GREATER GRAND CROSSING | Unverified Unverified | |
| 20-27-231-024-0000 | 7430 S COTTAGE GROVE AVE | Owned by City | _ | B3-2 | 6 GREATER GRAND CROSSING | Unverified | |
| 20-21-425-001-0000 | 7001 S VINCENNES AVE | Owned by City | _ | B3-3 | 6 GREATER GRAND CROSSING | Unverified | _ |
| 20-20-227-024-0000 | 6618 S MORGAN ST | Owned by City | | RS-3 | 6 ENGLEWOOD | Unverified | _ |
| 20-20-419-039-0000 | 6934 S MORGAN ST | Owned by City | - | RT-4 | 6 ENGLEWOOD | Unverified | |
| 20-20-430-010-0000 | 7031 S PEORIA ST | Owned by City | - | RT-4 | 6 ENGLEWOOD | Unverified | - |
| 20-29-209-005-0000 | 7209 S MAY ST | Owned by City | - | RT-4 | 6 ENGLEWOOD | Unverified | |
| 20-20-413-022-0000 | 916 W 69TH ST | Owned by City | - | RS-3 | 6 ENGLEWOOD | Unverified | |
| 20-20-231-030-0000 | 6636 S HALSTED ST | Owned by City | - | B3-2 | 6 ENGLEWOOD | Unverified | - |
| 20-20-230-028-0000 | 6626 S GREEN ST | Owned by City | - | RS-3 | 6 ENGLEWOOD | Unverified | - |
| 20-20-230-018-0000 | 6600 S GREEN ST | Owned by City | - | RS-3 | 6 ENGLEWOOD | Unverified | - |
| 20-20-221-021-0000 | 6545 S SANGAMON ST | Owned by City | - | RS-3 | 6 ENGLEWOOD | Unverified | - |
| 20-28-203-023-0000 | 7146 S WENTWORTH AVE | Owned by City | - | RT-4 | 6 GREATER GRAND CROSSING | Partially Verified | 3/24/1972 - |
| 20-21-416-001-0000 | 6903 S PERRY AVE | Owned by City | - | C1-2 | 6 GREATER GRAND CROSSING | Verified | 9/24/1963 - |
| 20-29-206-032-0000 | 7128 S GREEN ST | Owned by City | - | RS-3 | 6 ENGLEWOOD | Verified | 7/31/1992 - |
| 20-21-316-022-0000 | 6922 S WALLACE ST | Owned by City | - | RS-3 | 6 ENGLEWOOD | Partially Verified | 3/19/1960 - |
| 20-21-416-003-0000 20-28-218-007-0000 | 6907 S PERRY AVE 7325 S PRINCETON AVE | Owned by City Owned by City | - | RS-3 RT-4 | 6 GREATER GRAND CROSSING 6 GREATER GRAND CROSSING | Verified Unverified | 10/6/1995 - |
| 20-28-117-012-0000 | 414 W 74TH ST | Owned by City | - | RT-4 | 6 ENGLEWOOD | Unverified | - |
| 20-28-117-012-0000 | 7401 S EGGLESTON AVE | Owned by City | - | RT-4 | 6 GREATER GRAND CROSSING | Unverified | - |
| 20-28-304-005-0000 | 7517 S PARNELL AVE | Owned by City | - | RS-3 | 6 GREATER GRAND CROSSING | Unverified | |
| 20-28-324-010-0000 | 7831 S LOWE AVE | Owned by City | _ | RS-3 | 6 AUBURN GRESHAM | Unverified | |
| 20-27-212-047-0000 | 615 E 72ND ST | Owned by City | _ | RS-3 | 6 GREATER GRAND CROSSING | Unverified | _ |
| 20-28-208-017-0000 | 7255 S STEWART AVE | Owned by City | | RT-4 | 6 GREATER GRAND CROSSING | Unverified | _ |
| 20-28-210-019-0000 | 7210 S YALE AVE | Owned by City | | RT-4 | 6 GREATER GRAND CROSSING | Unverified | _ |
| 20-28-210-025-0000 | 7240 S YALE AVE | Owned by City | - | RT-4 | 6 GREATER GRAND CROSSING | Unverified | |
| 20-28-213-021-0000 | 7240 S PERRY AVE | Owned by City | - | RS-3 | 6 GREATER GRAND CROSSING | Verified | 11/14/1997 - |
| 20-28-213-024-0000 | 7250 S PERRY AVE | Owned by City | - | RS-3 | 6 GREATER GRAND CROSSING | Unverified | |
| 20-20-323-040-0000 | 6908 S RACINE AVE | Owned by City | - | B1-1 | 6 WEST ENGLEWOOD | Unverified | - |
| 20-21-308-014-0000 | 638 W 69TH ST | Owned by City | - | B3-2 | 6 ENGLEWOOD | Unverified | - |
| 20-21-308-021-0000 | 6824 S LOWE AVE | Owned by City | - | RT-4 | 6 ENGLEWOOD | Unverified | |
| 20-21-300-012-0000 | 6729 S HALSTED ST | Owned by City | - | B1-2 | 6 ENGLEWOOD | Unverified | |
| 20-21-302-015-0000 | 6733 S UNION AVE | Owned by City | - | RT-4 | 6 ENGLEWOOD | Unverified | - |
| 20-22-317-020-0000 | 6944 S PRAIRIE AVE | Owned by City | - | RS-3 | 6 GREATER GRAND CROSSING | Unverified | - |
| 20-22-319-002-0000 | 6905 S CALUMET AVE | Owned by City | - | B3-1 | 6 GREATER GRAND CROSSING | Unverified | - |
| 20-20-411-021-0000 | 1027 W 69TH ST | Owned by City | - | RS-3 | 6 ENGLEWOOD | Unverified | - |
| 20-21-302-032-0000 | 6742 S LOWE AVE | Owned by City | - | RT-4 | 6 ENGLEWOOD | Unverified | - |
| 20-21-302-040-0000 | 6735 S UNION AVE | Owned by City | - | RT-4 | 6 ENGLEWOOD | Unverified | - |
| 20-21-308-003-0000 | 6811 S UNION AVE | Owned by City | - | RT-4 | 6 ENGLEWOOD | Unverified | - |
| 20-20-415-026-0000 | 6808 S HALSTED ST | Owned by City | - | B3-2 | 6 ENGLEWOOD | Unverified | - |
| 20-20-418-038-0000 | 6940 S CARPENTER ST | Owned by City | - | RS-3 | 6 ENGLEWOOD | Unverified | - |
| 20-21-425-002-0000 20-21-425-003-0000 | 7003 S VINCENNES AVE 7005 S VINCENNES AVE | Owned by City Owned by City | - | B3-3 RS-3 | 6 GREATER GRAND CROSSING 6 GREATER GRAND CROSSING | Unverified Unverified | |
| 20-21-425-003-0000 | 7026 S ABERDEEN ST | Owned by City | - | RS-3 | 6 ENGLEWOOD | Unverified | |
| 20-20-429-001-0000 | 7001 S SANGAMON ST | Owned by City | | RT-4 | 6 ENGLEWOOD | Unverified | |
| 20-28-104-011-0000 | 7148 S PARNELL AVE | Owned by City | _ | M1-2 | 6 ENGLEWOOD | Unverified | |
| 20-28-107-026-0000 | 7120 S STEWART AVE | Owned by City | _ | RT-4 | 6 ENGLEWOOD | Unverified | _ |
| 20-21-308-012-0000 | 6845 S UNION AVE | Owned by City | _ | RT-4 | 6 ENGLEWOOD | Partially Verified | _ |
| 20-28-210-021-0000 | 7218 S YALE AVE | Owned by City | | RT-4 | 6 GREATER GRAND CROSSING | Partially Verified | _ |
| 20-27-203-045-0000 | 7108 S ST LAWRENCE AVE | Owned by City | - | RS-3 | 6 GREATER GRAND CROSSING | Unverified | |
| 20-21-328-033-0000 | 7042 S EGGLESTON AVE | Owned by City | - | RT-4 | 6 ENGLEWOOD | Partially Verified | - |
| 20-28-106-020-0000 | 7114 S EGGLESTON AVE | Owned by City | - | RT-4 | 6 ENGLEWOOD | Unverified | - |
| 20-21-317-007-0000 | 6918 S PARNELL AVE | Owned by City | - | RT-4 | 6 ENGLEWOOD | Unverified | |
| 20-21-326-015-0000 | 7049 S PARNELL AVE | Owned by City | - | RT-4 | 6 ENGLEWOOD | Partially Verified | - |
| 20-20-429-030-0000 | 916 W 71ST ST | Owned by City | - | RT-4 | 6 ENGLEWOOD | Unverified | - |
| 20-22-301-010-0000 | 6737 S WABASH AVE | Owned by City | - | RS-3 | 6 GREATER GRAND CROSSING | Unverified | - |
| 20-29-109-024-0000 | 1223 W 71ST PL | Owned by City | - | RS-2 | 6 WEST ENGLEWOOD | Unverified | |
| 20-28-311-023-0000 | 548 W 76TH ST | Owned by City | - | RS-3 | 6 GREATER GRAND CROSSING | Partially Verified | - |
| 20-20-320-032-0000 | 6928 S ADA ST | Owned by City | - | RS-3 | 6 WEST ENGLEWOOD | Partially Verified | - |
| 20-21-324-001-0000 | 7007 S LOWE AVE | Owned by City | - | RS-3 | 6 ENGLEWOOD | Partially Verified | - |
| 20-21-310-015-0000 20-20-327-018-0000 | 6835 S PARNELL AVE | Owned by City | - | RT-4 | 6 ENGLEWOOD | Partially Verified | |
| 20-20-327-018-0000 | 7000 S LOOMIS BLVD 6714 S GREEN ST | Owned by City Owned by City | - | RS-3 RS-3 | 6 WEST ENGLEWOOD 6 ENGLEWOOD | Partially Verified Unverified | - |
| 20-20-430-002-0000 | 7007 S PEORIA ST | Owned by City | | RT-4 | 6 ENGLEWOOD | Partially Verified | |
| 20-28-211-025-0000 | 7238 S WENTWORTH AVE | Owned by City | _ | C1-2 | 6 GREATER GRAND CROSSING | Unverified | |
| 20-28-108-027-0000 | 7218 S EMERALD AVE | Owned by City | _ | RS-3 | 6 ENGLEWOOD | Unverified | _ |
| 20-29-208-031-0000 | 7224 S MAY ST | Owned by City | - | RS-3 | 6 ENGLEWOOD | Unverified | - |
| 20-21-424-009-0000 | 7004 S VINCENNES AVE | Owned by City | - | RS-3 | 6 GREATER GRAND CROSSING | Partially Verified | - |
| 20-21-414-025-0000 | 6936 S WENTWORTH AVE | Owned by City | - | C1-2 | 6 GREATER GRAND CROSSING | Partially Verified | - |
| 20-28-218-013-0000 | 7347 S PRINCETON AVE | Owned by City | - | RT-4 | 6 GREATER GRAND CROSSING | Unverified | - |
| 20-21-414-030-0000 | 313 W 70TH ST | Owned by City | - | RT-4 | 6 GREATER GRAND CROSSING | Partially Verified | - |
| 20-22-421-025-0000 | 7004 S RHODES AVE | Owned by City | - | RS-3 | 6 GREATER GRAND CROSSING | Partially Verified | - |
| 20-21-315-042-0000 | 701 W 70TH ST | Owned by City | - | RS-3 | 6 ENGLEWOOD | Partially Verified | - |
| 20-21-423-012-0000 | 7008 S PERRY AVE | Owned by City | - | RS-3 | 6 GREATER GRAND CROSSING | Partially Verified | - |
| 20-28-110-028-0000 | 7226 S LOWE AVE | Owned by City | - | RT-4 | 6 ENGLEWOOD | Unverified | - |
| 20-20-418-016-0000 | 6937 S ABERDEEN ST | Owned by City | - | RS-3 | 6 ENGLEWOOD | Unverified | - |
| 20-20-407-044-0000 | 812 W 68TH ST | Owned by City | - | B3-2 | 6 ENGLEWOOD | Unverified | - |
| 20-28-203-026-0000 | 7109 S YALE AVE | Owned by City | - | RT-4 | 6 GREATER GRAND CROSSING | Unverified | - |
| 20-29-202-027-0000 20-28-200-020-0000 | 7110 S CARPENTER ST 7128 S HARVARD AVE | Owned by City Owned by City | - | RS-3 RT-4 | 6 ENGLEWOOD 6 GREATER GRAND CROSSING | Unverified Partially Verified | - |
| 20-28-208-009-0000 | 7237 S STEWART AVE | Owned by City | - | RT-4 | 6 GREATER GRAND CROSSING | Unverified | |
| 20-21-306-012-0000 | 6837 S HALSTED ST | Owned by City | _ | B1-2 | 6 ENGLEWOOD | Unverified | - |
| 20-21-306-029-0000 | 6834 S EMERALD AVE | Owned by City | - | RT-4 | 6 ENGLEWOOD | Unverified | _ |
| 20-28-203-031-0000 | 7152 S WENTWORTH AVE | Owned by City | - | RT-4 | 6 GREATER GRAND CROSSING | Partially Verified | _ |
| 20-28-202-009-0000 | 7125 S PRINCETON AVE | Owned by City | - | RT-4 | 6 GREATER GRAND CROSSING | Partially Verified | _ |
| 20-21-422-024-0000 | 7030 S WENTWORTH AVE | Owned by City | - | RT-4 | 6 GREATER GRAND CROSSING | Partially Verified | - |
| 20-21-416-008-0000 | 6921 S PERRY AVE | Owned by City | - | RS-3 | 6 GREATER GRAND CROSSING | Unverified | - |
| 20-28-122-005-0000 | 7412 S PARNELL AVE | Owned by City | - | RS-3 | 6 ENGLEWOOD | Partially Verified | - |
| 20-28-105-021-0000 | 7152 S NORMAL BLVD | Owned by City | - | RT-4 | 6 ENGLEWOOD | Partially Verified | - |
| 20-28-102-017-0000 | 7151 S UNION AVE | Owned by City | - | RS-3 | 6 ENGLEWOOD | Unverified | - |
| 20-29-114-048-0000 | 7200 S RACINE AVE | Owned by City | - | B1-1 | 6 WEST ENGLEWOOD | Unverified | - |
| 20-28-107-031-0000 | 7136 S STEWART AVE | Owned by City | - | RT-4 | 6 ENGLEWOOD | Unverified | |
| 20-21-307-031-0000 | 6850 S UNION AVE | Owned by City | - | RT-4 | 6 ENGLEWOOD | Partially Verified | - |
| 20-28-218-006-0000 | 7321 S PRINCETON AVE | Owned by City | - | RT-4 | 6 GREATER GRAND CROSSING | Unverified | - |
| 20-28-211-006-0000 | 7229 S YALE AVE | Owned by City | - | RT-4 | 6 GREATER GRAND CROSSING | Partially Verified | - |
| | | | | | | | |

| 20-20-330-026-0000 20-28-106-028-0000 | | | | | | | |
|------------------------------------------------------------------------------------------------------------------------------------------------------------------------------------------------------------------------------------------------------------------------------------------------------------------------------------------------------------------------------------------------------------------------------------------------------------------------------------------------------------------------------------------------------------------------------------------------------------------------------------------------------------------------------------------------------------------------------------------------------------------------------------------------------------------------------------------------------------------------------------------------------------------------------------------------------------------|--------------------------------------------------------------------------------------------------------------------------------------------------------------------------------------------------------------------------------------------------------------------------------------------------------------------------------------------------------------------------------------------------------------------------------------------------------------------------------------------------------------------------------------------------------------------------------------------------------------------------------------------------------------------------------------------------------------------------------------------------------------------------------------------------------------------------------------------------------------------------------------------------------------------------------------------------------------------------------------------------------------------------------------------------------------------------------------------------------------------------------------------------------------------------------------------------------------------------------------------------------------------------------------------------------------------------------------------------------------------------------------------------------------------------------------------------------------------------------------------------------------------------------------------------------------------------------------------------------------------------------------------------------------------------------------------------------------------------------------------------------------------------------------------------------------------------------------------------------------------------------------------------------------------------------------------------------------------------------------------------------------------------------------------------------------------------------------------------------------------------------|-------------------------------------------------------------------------------------------------------------------------------------------------------------------------------------------------------------------------------------------------------------------------------------------------------------------------------------------------------------------------------------------------------------------------------------------------------------------------------------------------------------------------------------------------------------------------------------------------------------------------------------------------------------------------------------------------------------------------------------------------------------------------------------------------------------------------------------------------------------------------------------------------------------------------------------------------------------------------------------------------------------------------------------------------|--------------------------------------------------------------------------------------------------------------------------------------------------------------------------------------------------------------------------------------------------------------------------------------------------------------------------------------------------------------------------------------------------------------------------------------------------------------------------------------------------------------------------------------------------------------------------------------------------------------------------------------------------------------------------------------------------------------------------------------------------------------------------------------------------------------------------------------------------------------------------------------------------------------------------------------------------------------------------------------------------------------------------------------------------------------------------------------------------------------------------------------------------------------------------------------------------------------------------------------------------------------------------------------------------------------------------------------------------------------------------------------------------------------------------------------------------------------------------------------------------------------------------------------------------------------------------------------------------------------------------------------------------------------------------------------------------------------------------------------------------------------------------------------------------------------------------------------------------------------|----------------------------------------------------------------------------------------------------------------------------------------------------------------------------------------------------------------------------------------------------------------------------------------------------------------------------------------------------------------------------------------------------------------------------------------------------------------------------------------------------------------------------------------------------------------------------------------------------------------------------------------------------------------------------------------------------------------------------------------------------------------------------------------------------------------------------------------------------------------------------------------------------------------------------------------------------------------------------------------------------------------------------------------------------------------------------------------------------------------------------------------------------------------------------------------------------|-------------------------------------------------------------------------------------------------------------------------------------------------------------------------------------------------------------------------------------------------------------------------------------------------------------------------------------------------------------------------------------------------------------------------------------------------------------------------------------------------------------------------------------------------------------------------------------------------------------------------------------------------------------------------------------------------------------------------------------------------------------------------------------------------------|------------------|---|
| 20-28-106-028-0000 | 7006 S ELIZABETH ST | Owned by City - | RS-3 | 6 WEST ENGLEWOOD | Unverified | - | _ |
| | 7140 S EGGLESTON AVE | Owned by City - | RT-4 | 6 ENGLEWOOD | Unverified | - | - |
| 20-29-212-018-0000 | 7243 S MORGAN ST | Owned by City - | RS-3 | 6 ENGLEWOOD | Unverified | - | - |
| 20-29-229-028-0000 | 7423 S GREEN ST | Owned by City - | B1-2 | 6 ENGLEWOOD | Partially Verified | - | - |
| 20-20-227-020-0000 | 6602 S MORGAN ST | Owned by City - | B1-1 | 6 ENGLEWOOD | Unverified | - | - |
| 20-20-320-002-0000 | 1355 W 69TH ST | Owned by City - | RS-3 | 6 WEST ENGLEWOOD | Unverified | - | - |
| 20-28-208-006-0000 | 7227 S STEWART AVE | Owned by City - | RT-4 | 6 GREATER GRAND CROSSING | Unverified | - | - |
| 20-28-302-032-0000 | 7543 S UNION AVE | Owned by City - | RS-3 | 6 ENGLEWOOD | Partially Verified | - | - |
| 20-20-322-037-0000 | 6946 S ELIZABETH ST | Owned by City - | RS-3 | 6 WEST ENGLEWOOD 6 GREATER GRAND CROSSING | Partially Verified | - | - |
| 20-22-300-026-0000 20-20-327-025-0000 | 6734 S WABASH AVE 7018 S LOOMIS BLVD | Owned by City - Owned by City - | RS-3 RS-3 | 6 WEST ENGLEWOOD | Unverified Unverified | - | - |
| 20-21-317-005-0000 | 6910 S PARNELL AVE | Owned by City - | RT-4 | 6 ENGLEWOOD | Unverified | - | - |
| 20-29-215-041-0000 | 7248 S HALSTED ST | Owned by City - | B1-2 | 6 ENGLEWOOD | Unverified | _ | _ |
| 20-21-424-008-0000 | 7002 S VINCENNES AVE | Owned by City - | RS-3 | 6 GREATER GRAND CROSSING | Partially Verified | _ | _ |
| 20-21-421-015-0000 | 7030 S YALE AVE | Owned by City - | RT-4 | 6 GREATER GRAND CROSSING | Unverified | - | - |
| 20-21-306-010-0000 | 6833 S HALSTED ST | Owned by City - | B1-2 | 6 ENGLEWOOD | Unverified | - | - |
| 20-21-310-044-0000 | 6847 S PARNELL AVE | Owned by City - | RT-4 | 6 ENGLEWOOD | Unverified | - | - |
| 20-21-326-020-0000 | 7008 S NORMAL BLVD | Owned by City - | RT-4 | 6 ENGLEWOOD | Unverified | - | - |
| 20-20-415-029-0000 | 6816 S HALSTED ST | Owned by City - | B3-2 | 6 ENGLEWOOD | Unverified | - | - |
| 20-20-329-009-0000 | 7025 S ADA ST | Owned by City - | RS-3 | 6 WEST ENGLEWOOD | Partially Verified | - | - |
| 20-21-309-016-1001 | 6850 S PARNELL AVE | Owned by City - | RT-4 | 6 ENGLEWOOD | Unverified | - | - |
| 20-20-430-001-0000 | 7005 S PEORIA ST | Owned by City - | RT-4 | 6 ENGLEWOOD | Partially Verified | - | - |
| 20-20-419-019-0000 | 6931 S CARPENTER ST | Owned by City - | RS-3 RT-4 | 6 ENGLEWOOD 6 GREATER GRAND CROSSING | Unverified | - | - |
| 20-28-223-012-0000 20-28-226-016-0000 | 7437 S STEWART AVE 7402 S WENTWORTH AVE | Owned by City - Owned by City - | RS-3 | 6 GREATER GRAND CROSSING | Partially Verified Partially Verified | - | - |
| 20-21-316-031-0000 | 6944 S WALLACE ST | Owned by City - | RS-3 | 6 ENGLEWOOD | Partially Verified | - | - |
| 20-28-220-053-0000 | 7342 S PERRY AVE | Owned by City - | RS-3 | 6 GREATER GRAND CROSSING | Unverified | - | _ |
| 20-20-219-002-0000 | 6509 S CARPENTER ST | Owned by City - | RS-3 | 6 ENGLEWOOD | Unverified | _ | _ |
| 20-20-431-002-0000 | 7005 S GREEN ST | Owned by City - | RT-4 | 6 ENGLEWOOD | Unverified | - | - |
| 20-21-306-037-0000 | 750 W 69TH ST | Owned by City - | B3-2 | 6 ENGLEWOOD | Partially Verified | - | - |
| 20-20-329-015-0000 | 7039 S ADA ST | Owned by City - | RS-3 | 6 WEST ENGLEWOOD | Unverified | - | - |
| 20-29-202-029-0000 | 7116 S CARPENTER ST | Owned by City - | RS-3 | 6 ENGLEWOOD | Unverified | - | - |
| 20-21-326-036-0000 | 7015 S PARNELL AVE | Owned by City - | RT-4 | 6 ENGLEWOOD | Partially Verified | - | - |
| 20-28-100-013-0000 | 7139 S HALSTED ST | Owned by City - | B1-2 | 6 ENGLEWOOD | Unverified | - | - |
| 20-21-325-007-0000 | 7020 S PARNELL AVE | Owned by City - | RT-4 | 6 ENGLEWOOD | Unverified | - | - |
| 20-28-300-023-0000 | 7524 S EMERALD AVE | Owned by City - | RS-3 | 6 ENGLEWOOD | Unverified | - | - |
| 20-29-215-001-0000 | 7201 S GREEN ST | Owned by City - | RS-3 | 6 ENGLEWOOD | Unverified | - | - |
| 20-28-208-016-0000 | 7253 S STEWART AVE | Owned by City - | RT-4 | 6 GREATER GRAND CROSSING | Unverified | - | - |
| 20-20-429-029-0000 | 918 W 71ST ST | Owned by City - | RT-4 | 6 ENGLEWOOD | Unverified | - | - |
| 20-27-230-013-0000 | 7435 S LANGLEY AVE | Owned by City - Owned by City - | RS-3 | 6 GREATER GRAND CROSSING | Partially Verified Unverified | - | - |
| 20-29-215-037-0000 20-28-105-023-0000 | 7234 S HALSTED ST 7130 S NORMAL BLVD | Owned by City - | B1-2 RT-4 | 6 ENGLEWOOD 6 ENGLEWOOD | Unverified | - | - |
| 20-20-414-036-0000 | 6846 S GREEN ST | Owned by City - | RS-3 | 6 ENGLEWOOD | Unverified | | - |
| 20-27-230-033-0000 | 708 E 75TH ST | Owned by City - | B1-1 | 6 GREATER GRAND CROSSING | Partially Verified | - | _ |
| 20-20-415-028-0000 | 6814 S HALSTED ST | Owned by City - | B3-2 | 6 ENGLEWOOD | Unverified | _ | _ |
| 20-21-420-043-0000 | 327 W 70TH PL | Owned by City - | C2-1 | 6 GREATER GRAND CROSSING | Unverified | - | - |
| 20-21-315-004-0000 | 6905 S UNION AVE | Owned by City - | B3-2 | 6 ENGLEWOOD | Partially Verified | - | - |
| 20-27-414-034-0000 | 7646 S EVANS AVE | Owned by City - | RS-3 | 6 GREATER GRAND CROSSING | Unverified | - | - |
| 20-29-104-022-0000 | 1227 W 71ST ST | Owned by City - | RS-3 | 6 WEST ENGLEWOOD | Partially Verified | - | - |
| 20-21-300-018-0000 | 6745 S HALSTED ST | Owned by City - | B1-2 | 6 ENGLEWOOD | Unverified | - | - |
| 20-21-317-019-0000 | 6858 S PARNELL AVE | Owned by City - | RT-4 | 6 ENGLEWOOD | Partially Verified | - | - |
| 20-29-215-043-0000 | 7252 S HALSTED ST | Owned by City - | B1-2 | 6 ENGLEWOOD | Unverified | - | - |
| 20-21-408-035-0000 | 6848 S LAFAYETTE AVE | Owned by City - | RS-3 | 6 GREATER GRAND CROSSING | Partially Verified | - | - |
| 20-20-322-027-0000 | 6922 S ELIZABETH ST | Owned by City - | RS-3 | 6 WEST ENGLEWOOD | Unverified | - | - |
| 20-29-215-038-0000 | 7242 S HALSTED ST | Owned by City - | B1-2 | 6 ENGLEWOOD | Unverified | - | - |
| 20-21-316-001-0000 20-21-420-044-0000 | 615 W 69TH ST 325 W 70TH PL | Owned by City - Owned by City - | B3-2 C2-1 | 6 ENGLEWOOD 6 GREATER GRAND CROSSING | Partially Verified Unverified | - | - |
| 20-20-431-001-0000 | 7003 S GREEN ST | Owned by City - | RT-4 | 6 ENGLEWOOD | Partially Verified | - | - |
| 20-21-306-011-0000 | 6835 S HALSTED ST | Owned by City - | B1-2 | 6 ENGLEWOOD | Unverified | - | _ |
| 20-28-223-016-0000 | 7451 S STEWART AVE | Owned by City - | B3-2 | 6 GREATER GRAND CROSSING | Unverified | _ | _ |
| 20-28-208-001-0000 | 106 W 72ND ST | Owned by City - | RS-3 | 6 GREATER GRAND CROSSING | Partially Verified | - | - |
| 20-28-122-004-0000 | 7408 S PARNELL AVE | Owned by City - | RS-3 | 6 ENGLEWOOD | Unverified | - | - |
| 20-20-323-003-0000 | 1215 W 69TH ST | Owned by City - | RS-3 | 6 WEST ENGLEWOOD | Unverified | - | - |
| 20-20-417-033-0000 | 6928 S ABERDEEN ST | Owned by City - | RS-3 | 6 ENGLEWOOD | Description of the state of | | |
| 20-20-330-035-0000 | 7030 S ELIZABETH ST | | | | Partially Verified | - | - |
| | | Owned by City - | RS-3 | 6 WEST ENGLEWOOD | Unverified | - - | - |
| 20-21-415-019-0000 | 117 W 69TH ST | Owned by City - | C1-2 | 6 WEST ENGLEWOOD 6 GREATER GRAND CROSSING | Unverified Partially Verified | - - - | - |
| 20-21-328-031-0000 | 7036 S STEWART AVE | Owned by City - Owned by City - | C1-2 RT-4 | 6 WEST ENGLEWOOD 6 GREATER GRAND CROSSING 6 ENGLEWOOD | Unverified Partially Verified Unverified | - - - | - |
| 20-21-328-031-0000 20-21-319-010-0000 | 7036 S STEWART AVE 6930 S PARNELL AVE | Owned by City - Owned by City - Owned by City - | C1-2 RT-4 RT-4 | 6 WEST ENGLEWOOD 6 GREATER GRAND CROSSING 6 ENGLEWOOD 6 ENGLEWOOD | Unverified Partially Verified Unverified Unverified | - - - - | |
| 20-21-328-031-0000 20-21-319-010-0000 20-21-422-025-0000 | 7036 S STEWART AVE 6930 S PARNELL AVE 7034 S WENTWORTH AVE | Owned by City - Owned by City - Owned by City - Owned by City - | C1-2 RT-4 RT-4 RT-4 | 6 WEST ENGLEWOOD 6 GREATER GRAND CROSSING 6 ENGLEWOOD 6 ENGLEWOOD 6 GREATER GRAND CROSSING | Unverified Partially Verified Unverified Unverified Partially Verified | - | |
| 20-21-328-031-0000 20-21-319-010-0000 20-21-422-025-0000 20-21-315-005-0000 | 7036 S STEWART AVE 6930 S PARNELL AVE 7034 S WENTWORTH AVE 6909 S UNION AVE | Owned by City - | C1-2 RT-4 RT-4 RT-4 RS-3 | 6 WEST ENGLEWOOD 6 GREATER GRAND CROSSING 6 ENGLEWOOD 6 ENGLEWOOD 6 GREATER GRAND CROSSING 6 ENGLEWOOD | Unverified Partially Verified Unverified Unverified Partially Verified Partially Verified | | |
| 20-21-328-031-0000 20-21-319-010-0000 20-21-422-025-0000 20-21-315-005-0000 20-21-302-020-0000 | 7036 S STEWART AVE 6930 S PARNELL AVE 7034 S WENTWORTH AVE 6909 S UNION AVE 627 W 68TH ST | Owned by City - | C1-2 RT-4 RT-4 RT-4 RS-3 RT-4 | 6 WEST ENGLEWOOD 6 GREATER GRAND CROSSING 6 ENGLEWOOD 6 ENGLEWOOD 6 GREATER GRAND CROSSING 6 ENGLEWOOD 6 ENGLEWOOD 6 ENGLEWOOD | Unverified Partially Verified Unverified Unverified Partially Verified Partially Verified Partially Verified | | - |
| 20-21-328-031-0000 20-21-319-010-0000 20-21-422-025-0000 20-21-315-005-0000 20-21-302-020-0000 20-28-105-009-0000 | 7036 S STEWART AVE 6930 S PARNELL AVE 7034 S WENTWORTH AVE 6909 S UNION AVE 627 W 68TH ST 7106 S NORMAL BLVD | Owned by City - | C1-2 RT-4 RT-4 RT-4 RS-3 RT-4 RT-4 | 6 WEST ENGLEWOOD 6 GREATER GRAND CROSSING 6 ENGLEWOOD 6 ENGLEWOOD 6 GREATER GRAND CROSSING 6 ENGLEWOOD 6 ENGLEWOOD 6 ENGLEWOOD 6 ENGLEWOOD 6 ENGLEWOOD | Unverified Partially Verified Unverified Unverified Partially Verified Partially Verified Partially Verified Partially Verified | | |
| 20-21-328-031-0000 20-21-319-010-0000 20-21-422-025-0000 20-21-315-005-0000 20-21-302-020-0000 | 7036 S STEWART AVE 6930 S PARNELL AVE 7034 S WENTWORTH AVE 6909 S UNION AVE 627 W 68TH ST | Owned by City - | C1-2 RT-4 RT-4 RT-4 RS-3 RT-4 | 6 WEST ENGLEWOOD 6 GREATER GRAND CROSSING 6 ENGLEWOOD 6 ENGLEWOOD 6 GREATER GRAND CROSSING 6 ENGLEWOOD 6 ENGLEWOOD 6 ENGLEWOOD | Unverified Partially Verified Unverified Unverified Partially Verified Partially Verified Partially Verified | | - |
| 20-21-328-031-0000 20-21-319-010-0000 20-21-319-010-0000 20-21-315-005-0000 20-21-302-020-0000 20-21-302-000-0000 20-21-321-004-0000 | 7036 S STEWART AVE 6930 S PARNELL AVE 7034 S WENTWORTH AVE 6909 S UNION AVE 627 W 68TH ST 7106 S NORMAL BLVD 7009 S HALSTED ST | Owned by City - | C1-2 RT-4 RT-4 RT-4 RS-3 RT-4 RT-4 B1-2 | 6 WEST ENGLEWOOD 6 GREATER GRAND CROSSING 6 ENGLEWOOD 6 ENGLEWOOD 6 GREATER GRAND CROSSING 6 ENGLEWOOD 6 ENGLEWOOD 6 ENGLEWOOD 6 ENGLEWOOD 6 ENGLEWOOD 6 ENGLEWOOD | Unverified Partially Verified Unverified Unverified Partially Verified Partially Verified Partially Verified Partially Verified Unverified Unverified | | |
| 20-21-328-031-0000 20-21-319-010-0000 20-21-319-010-0000 20-21-315-005-0000 20-21-302-020-0000 20-28-105-009-0000 20-21-312-004-0000 20-29-211-018-0000 | 7036 S STEWART AVE 6930 S PARNELL AVE 7034 S WENTWORTH AVE 6909 S UNION AVE 627 W 68TH ST 7106 S NORMAL BLVD 7009 S HALSTED ST 7249 S CARPENTER ST | Owned by City - | C1-2 RT-4 RT-4 RT-4 RS-3 RT-4 RT-4 B1-2 RS-3 | 6 WEST ENGLEWOOD 6 GREATER GRAND CROSSING 6 ENGLEWOOD 6 ENGLEWOOD 6 GREATER GRAND CROSSING 6 ENGLEWOOD | Unverified Partially Verified Unverified Unverified Partially Verified Partially Verified Partially Verified Partially Verified Unverified Unverified Unverified | | |
| 20-21-328-031-0000 20-21-319-010-0000 20-21-319-0000 20-21-315-005-0000 20-21-302-020-0000 20-21-302-020-0000 20-21-321-004-0000 20-29-211-018-0000 20-20-227-022-0000 | 7036 S STEWART AVE 6903 S PARNELL AVE 7034 S WENTWORTH AVE 6909 S UNION AVE 627 W 68TH ST 7106 S NORMAL BLVD 7009 S HALSTED ST 7249 S CARPENTER ST 7018 S MORGAN ST | Owned by City | C1-2 RT-4 RT-4 RT-4 RS-3 RT-4 RT-4 B1-2 RS-3 RT-4 | 6 WEST ENGLEWOOD 6 GREATER GRAND CROSSING 6 ENGLEWOOD 6 ENGLEWOOD 6 GREATER GRAND CROSSING 6 ENGLEWOOD | Unverified Partially Verified Unverified Unverified Partially Verified Partially Verified Partially Verified Partially Verified Unverified Unverified Unverified Unverified Unverified | | |
| 20-21-328-031-0000 20-21-319-010-0000 20-21-319-0000 20-21-315-005-0000 20-21-315-005-0000 20-21-302-020-0000 20-21-321-004-0000 20-29-211-018-0000 20-29-211-018-0000 20-29-211-018-0000 20-28-123-019-0000 20-28-123-019-0000 20-28-208-018-0000 20-28-208-018-0000 | 7036 S STEWART AVE 6909 S PARNELL AVE 7034 S WENTWORTH AVE 6909 S UNION AVE 627 W 68TH ST 7106 S NORMAL BLVD 7009 S HALSTED ST 7249 S CARPENTER ST 7018 S MORGAN ST 7412 S NORMAL AVE 7248 S MAY ST 117 W 73RD ST | Owned by City | C1-2 RT-4 RT-4 RT-4 RS-3 RT-4 RT-4 B1-2 RS-3 RT-4 RS-3 RS-3 RS-3 | 6 WEST ENGLEWOOD 6 GREATER GRAND CROSSING 6 ENGLEWOOD 6 ENGLEWOOD 6 GREATER GRAND CROSSING 6 ENGLEWOOD 6 GREATER GRAND CROSSING | Unverified Partially Verified Unverified Unverified Unverified Partially Verified Partially Verified Partially Verified Unverified Unverified Unverified Unverified Unverified Unverified Unverified Partially Verified Partially Verified Partially Verified Partially Verified | | |
| 20-21-328-031-0000 20-21-319-010-0000 20-21-319-010-0000 20-21-315-005-0000 20-21-302-020-0000 20-21-302-009-0000 20-21-321-004-0000 20-29-211-018-0000 20-29-211-018-0000 20-29-208-018-0000 20-29-208-041-0000 20-28-208-018-0000 20-21-421-003-0000 | 7036 S STEWART AVE 6930 S PARNELL AVE 6930 S PARNELL AVE 6909 S UNION AVE 627 W 68TH ST 7106 S NORMAL BLVD 7009 S HALSTED ST 7249 S CARPENTER ST 7018 S MORGAN ST 7412 S NORMAL AVE 7248 S MAY ST 117 W 73RD ST 7027 S PRINCETON AVE | Owned by City | C1-2 RT-4 RT-4 RS-3 RT-4 RT-4 B1-2 RS-3 RT-4 RS-3 RS-3 RS-3 RS-3 | 6 WEST ENGLEWOOD 6 GREATER GRAND CROSSING 6 ENGLEWOOD 6 ENGLEWOOD 6 GREATER GRAND CROSSING 6 ENGLEWOOD 6 GREATER GRAND CROSSING 6 GREATER GRAND CROSSING | Unverified Partially Verified Unverified Unverified Partially Verified Partially Verified Partially Verified Partially Verified Unverified Unverified Unverified Unverified Partially Verified Unverified Partially Verified Unverified Partially Verified Partially Verified Partially Verified | | |
| 20-21-328-031-0000 20-21-319-010-0000 20-21-319-010-0000 20-21-315-005-0000 20-21-302-020-0000 20-28-105-009-0000 20-29-211-018-0000 20-29-211-018-0000 20-29-212-019-0000 20-28-123-019-0000 20-28-123-019-0000 20-28-208-018-0000 20-28-208-018-0000 20-28-217-007-0000 | 7036 S STEWART AVE 6930 S PARNELL AVE 7034 S WENTWORTH AVE 6909 S UNION AVE 627 W 68TH ST 7106 S NORMAL BLVD 7009 S HALSTED ST 7249 S CARPENTER ST 7018 S MORGAN ST 7412 S NORMAL AVE 7248 S MAY ST 117 W 73RD ST 7027 S PRINCETON AVE 7331 S HARVARD AVE | Owned by City | C1-2 RT-4 RT-4 RS-3 RT-4 B1-2 RS-3 RT-4 RS-3 RS-3 RS-3 RS-3 RS-3 RT-4 | 6 WEST ENGLEWOOD 6 GREATER GRAND CROSSING 6 ENGLEWOOD 6 ENGLEWOOD 6 GREATER GRAND CROSSING 6 ENGLEWOOD 6 GREATER GRAND CROSSING 6 GREATER GRAND CROSSING 6 GREATER GRAND CROSSING | Unverified Partially Verified Unverified Unverified Partially Verified Partially Verified Partially Verified Partially Verified Unverified Unverified Unverified Unverified Unverified Unverified Unverified Partially Verified Unverified Partially Verified Partially Verified Unverified Unverified Unverified Unverified | | |
| 20-21-328-031-0000 20-21-319-010-0000 20-21-319-0000 20-21-315-005-0000 20-21-315-005-0000 20-21-302-020-0000 20-21-321-004-0000 20-29-211-018-0000 20-29-211-018-0000 20-29-210-018-0000 20-28-123-019-0000 20-28-208-048-0000 20-21-421-003-0000 20-28-217-007-0000 20-28-219-079-0000 | 7036 S STEWART AVE 6909 S PARNELL AVE 7034 S WENTWORTH AVE 6909 S UNION AVE 627 W 68TH ST 7106 S NORMAL BLVD 7009 S HALSTED ST 7249 S CARPENTER ST 7018 S MORGAN ST 7412 S NORMAL AVE 7248 S MAY ST 117 W 73RD ST 7027 S PRINCETON AVE 6916 S LOOMIS BLVD | Owned by City | C1-2 RT-4 RT-4 RS-3 RT-4 B1-2 RS-3 RT-4 RS-3 RS-3 RS-3 RS-3 RT-4 RS-3 | 6 WEST ENGLEWOOD 6 GREATER GRAND CROSSING 6 ENGLEWOOD 6 ENGLEWOOD 6 ERGLEWOOD 6 ENGLEWOOD 6 GREATER GRAND CROSSING | Unverified Partially Verified Unverified Unverified Partially Verified Partially Verified Partially Verified Partially Verified Unverified Unverified Unverified Unverified Partially Verified Partially Verified Partially Verified Unverified Unverified Unverified Unverified Unverified | | |
| 20-21-328-031-0000 20-21-319-0110-0000 20-21-319-010-0000 20-21-315-005-0000 20-21-302-020-0000 20-21-302-020-0000 20-21-321-004-0000 20-29-211-018-0000 20-29-211-018-0000 20-29-208-041-0000 20-29-208-041-0000 20-28-208-018-0000 20-28-217-007-0000 20-28-217-007-0000 20-28-225-019-0000 | 7036 S STEWART AVE 6930 S PARNELL AVE 7034 S WENTWORTH AVE 6909 S UNION AVE 627 W 68TH ST 7106 S NORMAL BLVD 7009 S HALSTED ST 7249 S CARPENTER ST 7018 S MORGAN ST 7412 S NORMAL AVE 7248 S MAY ST 117 W 73RD ST 7027 S PRINCETON AVE 7331 S HARVARD AVE 6916 S LOOMIS BLVD 7420 S VINCENNES AVE | Owned by City | C1-2 RT-4 RT-4 RT-4 RS-3 RT-4 B1-2 RS-3 RT-4 RS-3 RS-3 RS-3 RS-3 RS-3 RT-4 RT-4 | 6 WEST ENGLEWOOD 6 GREATER GRAND CROSSING 6 ENGLEWOOD 6 ENGLEWOOD 6 GREATER GRAND CROSSING 6 ENGLEWOOD 6 GREATER GRAND CROSSING 6 GREATER GRAND CROSSING 6 WEST ENGLEWOOD 6 WEST ENGLEWOOD | Unverified Partially Verified Unverified Unverified Partially Verified Partially Verified Partially Verified Partially Verified Unverified Unverified Unverified Unverified Partially Verified Unverified Unverified Unverified Unverified Unverified Unverified Partially Verified Unverified Partially Verified Unverified Unverified Unverified Partially Verified Partially Verified | | |
| 20-21-328-031-0000 20-21-319-010-0000 20-21-319-010-0000 20-21-315-005-0000 20-21-302-020-0000 20-21-302-000-0000 20-21-310-00-0000 20-29-211-018-0000 20-29-211-018-0000 20-29-208-018-0000 20-28-123-019-0000 20-28-213-019-0000 20-28-213-019-0000 20-28-211-007-0000 20-208-018-0000 20-21-421-003-0000 20-28-217-007-0000 20-28-215-019-0000 20-28-215-00000 20-28-215-00000 20-28-215-00000 20-28-215-00000 | 7036 S STEWART AVE 6903 S PARNELL AVE 7034 S WENTWORTH AVE 6909 S UNION AVE 6909 S UNION AVE 6709 S UNION AVE 7009 S HALSTED ST 7249 S CARPENTER ST 7018 S MORGAN ST 7412 S NORMAL AVE 7248 S MAY ST 117 W 73RD ST 7027 S PRINCETON AVE 7331 S HARVARD AVE 6916 S LOOMIS BLVD 7420 S VINCENNES AVE 6913 S RACINE AVE | Owned by City | C1-2 RT-4 RT-4 RT-4 RS-3 RT-4 RT-2 RS-3 RT-4 RS-3 RS-3 RS-3 RT-4 RS-3 C1-2 C1-1 | 6 WEST ENGLEWOOD 6 GREATER GRAND CROSSING 6 ENGLEWOOD 6 ENGLEWOOD 6 GREATER GRAND CROSSING 6 ENGLEWOOD 6 GREATER GRAND CROSSING 6 GREATER GRAND CROSSING 6 GREATER GRAND CROSSING 6 WEST ENGLEWOOD 6 GREATER GRAND CROSSING 6 GREATER GRAND CROSSING 6 WEST ENGLEWOOD 6 GREATER GRAND CROSSING 6 GREATER GRAND CROSSING | Unverified Partially Verified Unverified Unverified Partially Verified Partially Verified Partially Verified Partially Verified Unverified Partially Verified Unverified Partially Verified Unverified Unverified Unverified Unverified Unverified Unverified | | |
| 20-21-328-031-0000 20-21-319-0110-0000 20-21-319-010-0000 20-21-315-005-0000 20-21-302-020-0000 20-21-302-020-0000 20-21-321-004-0000 20-29-211-018-0000 20-29-211-018-0000 20-29-208-041-0000 20-29-208-041-0000 20-28-208-018-0000 20-28-217-007-0000 20-28-217-007-0000 20-28-225-019-0000 | 7036 S STEWART AVE 6909 S PARNELL AVE 7034 S WENTWORTH AVE 6909 S UNION AVE 627 W 68TH ST 7106 S NORMAL BLVD 7009 S HALSTED ST 7249 S CARPENTER ST 7018 S MORGAN ST 7412 S NORMAL AVE 7248 S MAY ST 117 W 73RD ST 7027 S PRINCETON AVE 7331 S HARVARD AVE 6916 S LOOMIS BLVD 7420 S VINCENNES AVE 6913 S RACINE AVE 7322 S HALSTED ST | Owned by City | C1-2 RT-4 RT-4 RT-4 R5-3 RT-4 R5-3 RT-4 R5-3 R5-3 RT-4 R5-3 C1-2 C1-1 B1-2 | 6 WEST ENGLEWOOD 6 GREATER GRAND CROSSING 6 ENGLEWOOD 6 ENGLEWOOD 6 ERGATER GRAND CROSSING 6 ENGLEWOOD 6 GREATER GRAND CROSSING 6 GREATER GRAND CROSSING 6 GREATER GRAND CROSSING 6 WEST ENGLEWOOD 6 ENGLET GRAND CROSSING 6 WEST ENGLEWOOD 6 GREATER GRAND CROSSING 6 WEST ENGLEWOOD 6 GREATER GRAND CROSSING 6 ENGLEWOOD 6 ENGLEWOOD 6 ENGLEWOOD | Unverified Verified Unverified Unverified Unverified Unverified Partially Verified Partially Verified Partially Verified Unverified Unverified Unverified Unverified Unverified Unverified Unverified Unverified Partially Verified Partially Verified Unverified | | |
| 20-21-328-031-0000 20-21-319-010-0000 20-21-319-0000 20-21-315-005-0000 20-21-315-005-0000 20-21-302-020-0000 20-21-321-004-0000 20-29-211-018-0000 20-29-211-018-0000 20-29-210-018-0000 20-28-128-019-0000 20-28-208-041-0000 20-28-208-041-0000 20-28-217-007-0000 20-28-217-007-0000 20-28-215-019-0000 20-28-215-019-0000 20-28-215-019-0000 20-29-215-036-0000 20-29-215-036-0000 | 7036 S STEWART AVE 6903 S PARNELL AVE 7034 S WENTWORTH AVE 6909 S UNION AVE 6909 S UNION AVE 6709 S UNION AVE 7009 S HALSTED ST 7249 S CARPENTER ST 7018 S MORGAN ST 7412 S NORMAL AVE 7248 S MAY ST 117 W 73RD ST 7027 S PRINCETON AVE 7331 S HARVARD AVE 6916 S LOOMIS BLVD 7420 S VINCENNES AVE 6913 S RACINE AVE | Owned by City | C1-2 RT-4 RT-4 RT-4 RS-3 RT-4 RT-2 RS-3 RT-4 RS-3 RS-3 RS-3 RT-4 RS-3 C1-2 C1-1 | 6 WEST ENGLEWOOD 6 GREATER GRAND CROSSING 6 ENGLEWOOD 6 ENGLEWOOD 6 GREATER GRAND CROSSING 6 ENGLEWOOD 6 GREATER GRAND CROSSING 6 GREATER GRAND CROSSING 6 GREATER GRAND CROSSING 6 WEST ENGLEWOOD 6 GREATER GRAND CROSSING 6 GREATER GRAND CROSSING 6 WEST ENGLEWOOD 6 GREATER GRAND CROSSING 6 GREATER GRAND CROSSING | Unverified Partially Verified Unverified Unverified Partially Verified Partially Verified Partially Verified Partially Verified Unverified Partially Verified Unverified Partially Verified Unverified Unverified Unverified Unverified Unverified Unverified | | |
| 20-21-328-031-0000 20-21-319-0110-0000 20-21-319-010-0000 20-21-315-005-0000 20-21-302-020-0000 20-21-302-020-0000 20-21-321-004-0000 20-29-211-018-0000 20-29-211-018-0000 20-29-208-041-0000 20-29-208-041-0000 20-28-208-018-0000 20-28-217-007-0000 20-28-217-007-0000 20-28-215-036-0000 20-29-215-036-0000 20-29-215-036-0000 20-28-211-003-0000 | 7036 S STEWART AVE 6930 S PARNELL AVE 7034 S WENTWORTH AVE 6909 S UNION AVE 627 W 68TH ST 7106 S NORMAL BLVD 7009 S HALSTED ST 7249 S CARPENTER ST 7018 S MORGAN ST 7412 S NORMAL AVE 7248 S MAY ST 117 W 73RD ST 7027 S PRINCETON AVE 7331 S HARVARD AVE 6916 S LOOMIS BLVD 7420 S VINCENNES AVE 6913 S RACINE AVE 6913 S RACINE AVE 6913 S RACINE AVE 6913 S HALSTED ST 7217 S YALE AVE | Owned by City | C1-2 RT-4 RT-4 RT-4 R5-3 RT-4 B1-2 R5-3 RT-4 R5-3 R5-3 RT-4 RF-3 C1-2 C1-1 C1-2 RT-4 | 6 WEST ENGLEWOOD 6 GREATER GRAND CROSSING 6 ENGLEWOOD 6 ENGLEWOOD 6 GREATER GRAND CROSSING 6 ENGLEWOOD 6 GREATER GRAND CROSSING 6 GREATER GRAND CROSSING 6 GREATER GRAND CROSSING 6 WEST ENGLEWOOD 6 GREATER GRAND CROSSING 6 ENGLEWOOD 6 ENGLEWOOD 6 ENGLEWOOD 6 GREATER GRAND CROSSING | Unverified Partially Verified Unverified Unverified Partially Verified Partially Verified Partially Verified Partially Verified Unverified | | |
| 20-21-328-031-0000 20-21-319-010-0000 20-21-319-010-0000 20-21-315-005-0000 20-21-315-005-0000 20-21-315-005-0000 20-21-321-004-0000 20-22-1321-004-0000 20-29-218-010-0000 20-28-123-019-0000 20-28-123-019-0000 20-28-208-018-0000 20-21-421-003-0000 20-28-219-0000 20-28-219-0000 20-28-219-0000 20-28-219-0000 20-28-215-036-0000 20-29-215-036-0000 20-28-211-003-0000 20-28-211-003-0000 | 7036 S STEWART AVE 6930 S PARNELL AVE 7034 S WENTWORTH AVE 6909 S UNION AVE 627 W 68TH ST 7106 S NORMAL BLVD 7009 S HALSTED ST 7249 S CARPENTER ST 7018 S MORGAN ST 7412 S NORMAL AVE 7248 S MAY ST 117 W 73RD ST 7027 S PRINCETON AVE 7331 S HARVARD AVE 6916 S LOOMIS BLVD 7420 S VINCENNES AVE 6913 S RACINE AVE 6913 S RACINE AVE 6933 S ELIZABETH ST 7441 S STEWART AVE 6824 S PEORIA ST | Owned by City | C1-2 RT-4 RT-4 RT-4 RT-4 RT-4 RT-4 B1-2 RS-3 RS-3 RS-3 RS-3 RS-3 RS-3 RS-3 RT-4 RT-4 RS-3 RS-3 RS-3 RT-4 RT-4 RT-4 RT-4 RT-4 RT-4 RT-4 RT-4 | 6 WEST ENGLEWOOD 6 GREATER GRAND CROSSING 6 ENGLEWOOD 6 ENGLEWOOD 6 GREATER GRAND CROSSING 6 ENGLEWOOD 6 GREATER GRAND CROSSING 6 GREATER GRAND CROSSING 6 GREATER GRAND CROSSING 6 WEST ENGLEWOOD 6 ENGLEWOOD 6 GREATER GRAND CROSSING 6 GREATER GRAND CROSSING 6 WEST ENGLEWOOD 6 GREATER GRAND CROSSING 6 ENGLEWOOD 6 GREATER GRAND CROSSING 6 WEST ENGLEWOOD | Unverified Partially Verified Unverified Unverified Partially Verified Partially Verified Partially Verified Partially Verified Unverified | | |
| 20-21-328-031-0000 20-21-319-010-0000 20-21-319-010-0000 20-21-315-005-0000 20-21-315-005-0000 20-21-302-020-0000 20-21-321-004-0000 20-21-321-004-0000 20-29-210-118-0000 20-28-123-019-0000 20-28-123-019-0000 20-28-123-019-0000 20-21-421-003-0000 20-28-219-0000 20-28-219-0000 20-28-219-0000 20-28-219-0000 20-28-219-0000 20-28-219-0000 20-28-219-0000 20-28-219-0000 20-28-219-0000 20-28-219-0000 20-28-219-0000 20-28-219-0000 20-28-219-0000 20-28-219-0000 20-28-219-0000 20-28-23-010-0000 20-28-23-010-0000 20-28-23-010-0000 20-28-23-010-0000 20-28-23-010-0000 20-28-23-010-0000 20-28-23-010-0000 20-28-23-010-0000 20-28-23-010-0000 20-20-213-033-0000 20-20-213-033-0000 20-20-213-033-0000 | 7036 S STEWART AVE 6909 S PARNELL AVE 7034 S WENTWORTH AVE 6909 S UNION AVE 627 W 68TH ST 7106 S NORMAL BLVD 7009 S HALSTED ST 7249 S CARPENTER ST 7018 S MORGAN ST 7412 S NORMAL AVE 7248 S MAY ST 117 W 73RD ST 7027 S PRINCETON AVE 7331 S HARVARD AVE 6916 S LOOMIS BLVD 7420 S VINCENNES AVE 6913 S RACINE AVE 7322 S HALSTED ST 7217 S YALE AVE 6933 S ELIZABETH ST 7441 S STEWART AVE 6824 S PEORIA ST 6824 S PEORIA ST 6824 S PEORIA ST | Owned by City | C1-2 RT-4 RT-4 RT-4 RT-4 RT-4 RT-4 RT-4 RS-3 RT-4 RS-3 RS-3 RT-4 RS-3 C1-2 C1-1 B1-2 RT-4 RS-3 RT-4 RS-3 RT-4 RT-4 RS-3 RT-4 RT-4 RT-4 RT-4 RT-4 RT-4 RT-4 RT-4 | 6 WEST ENGLEWOOD 6 GREATER GRAND CROSSING 6 ENGLEWOOD 6 ENGLEWOOD 6 GREATER GRAND CROSSING 6 ENGLEWOOD 6 GREATER GRAND CROSSING 6 ENGLEWOOD 6 GREATER GRAND CROSSING 6 ENGLEWOOD 6 GREATER GRAND CROSSING 6 ENGLEWOOD 6 GREATER GRAND CROSSING | Unverified Partially Verified Unverified Unverified Unverified Partially Verified Partially Verified Partially Verified Unverified Partially Verified Unverified Partially Verified | | |
| 20-21-328-031-0000 20-21-319-010-0000 20-21-319-010-0000 20-21-315-005-0000 20-21-315-005-0000 20-21-302-020-0000 20-21-321-004-0000 20-29-211-018-0000 20-29-211-018-0000 20-28-128-019-0000 20-28-128-019-0000 20-28-208-041-0000 20-28-211-003-0000 20-28-217-007-0000 20-28-215-036-0000 20-28-215-036-0000 20-28-211-003-0000 20-28-211-003-0000 20-28-211-003-0000 20-28-211-003-0000 20-28-211-003-0000 20-28-211-003-0000 20-28-211-003-0000 20-28-23-010-0000 20-28-23-010-0000 20-28-23-010-0000 20-28-23-010-0000 20-28-23-010-0000 20-28-23-010-0000 20-28-23-010-0000 20-28-23-010-0000 20-28-23-010-0000 20-28-23-010-0000 20-28-23-010-0000 20-28-23-010-0000 20-28-23-010-0000 20-28-23-010-0000 20-28-23-010-0000 20-28-209-024-0000 | 7036 S STEWART AVE 6903 S PARNELL AVE 7034 S WENTWORTH AVE 6909 S UNION AVE 627 W 68TH ST 7106 S NORMAL BLVD 7009 S HALSTED ST 7249 S CARPENTER ST 7018 S MORGAN ST 7412 S NORMAL AVE 7248 S MAY ST 117 W 73RD ST 7027 S PRINCETON AVE 7331 S HARVARD AVE 6916 S LOOMIS BLVD 7420 S VINCENNES AVE 6913 S RACINE AVE 7232 S HALSTED ST 7217 S YALE AVE 6933 S ELIZABETH ST 7441 S STEWART AVE 6824 S PEORIA ST 6829 S HARVARD AVE 7246 S PRINCETON AVE | Owned by City | C1-2 RT-4 RT-4 RT-4 R5-3 RT-4 R5-3 RT-4 R5-3 RT-4 R5-3 RT-4 R5-3 C1-2 C1-1 B1-2 RT-4 R5-3 RT-4 R5-3 RT-4 R5-3 RT-4 R5-3 RT-4 R5-3 RT-4 RT-4 R5-3 RT-4 RT-4 RT-4 RT-4 RT-4 RT-4 RT-4 RT-4 | 6 WEST ENGLEWOOD 6 GREATER GRAND CROSSING 6 ENGLEWOOD 6 ENGLEWOOD 6 GREATER GRAND CROSSING 6 ENGLEWOOD 6 GREATER GRAND CROSSING 6 GREATER GRAND CROSSING 6 GREATER GRAND CROSSING 6 GREATER GRAND CROSSING 6 ENGLEWOOD 6 GREATER GRAND CROSSING 6 WEST ENGLEWOOD 6 GREATER GRAND CROSSING 6 WEST ENGLEWOOD 6 GREATER GRAND CROSSING 6 GREATER GRAND CROSSING 6 GREATER GRAND CROSSING | Unverified Verified Unverified Unverified Unverified Unverified Partially Verified Partially Verified Partially Verified Unverified | | |
| 20-21-328-031-0000 20-21-319-0110-0000 20-21-319-010-0000 20-21-315-005-0000 20-21-302-020-0000 20-21-302-020-0000 20-21-302-0000 20-22-11-018-0000 20-29-211-018-0000 20-29-211-018-0000 20-29-208-041-0000 20-28-218-018-0000 20-28-218-0019-0000 20-28-217-007-0000 20-28-217-007-0000 20-28-217-007-0000 20-28-217-007-0000 20-28-217-007-0000 20-28-217-007-0000 20-28-217-007-0000 20-28-217-007-0000 20-28-217-007-0000 20-28-217-007-0000 20-29-215-036-0000 20-28-210-0000 20-28-211-003-0000 20-28-211-003-0000 20-28-210-0000 20-28-210-0000 20-28-29-00000 20-28-29-00000 20-28-29-00000 20-28-29-00000 20-28-29-00000 20-28-29-00000 20-28-29-000000 20-28-29-000000 20-28-20-00000000000000000000000 | 7036 S STEWART AVE 6930 S PARNELL AVE 7034 S WENTWORTH AVE 6909 S UNION AVE 627 W 68TH ST 7106 S NORMAL BLVD 7009 S HALSTED ST 7249 S CARPENTER ST 7018 S MORGAN ST 7412 S NORMAL AVE 7248 S MAY ST 117 W 73RD ST 7027 S PRINCETON AVE 7331 S HARVARD AVE 6916 S LOOMIS BLVD 7420 S VINCENNES AVE 6913 S RACINE AVE 6933 S RACINE AVE 6933 S ELIZABETH ST 7411 S TWALE AVE 6933 S ELIZABETH ST 7441 S STEWART AVE 6824 S PEORIA ST 6929 S HARVARD AVE 7426 S PRINCETON AVE 7319 S HARVARD AVE 7429 S S HARVARD AVE 7431 S STEWART AVE 6824 S PEORIA ST 6929 S HARVARD AVE 7426 S PRINCETON AVE 7113 S NORMAL BLVD | Owned by City | C1-2 RT-4 RT-4 RT-4 RT-4 RT-4 B1-2 RS-3 RS-3 RS-3 RS-3 RS-3 RT-4 RS-3 RT-4 RT-4 RS-3 RT-4 RT-4 RS-3 RT-4 RT-4 RS-3 RT-4 RT-4 RT-4 RT-4 RT-4 RT-4 RT-4 RT-4 | 6 WEST ENGLEWOOD 6 GREATER GRAND CROSSING 6 ENGLEWOOD 6 ENGLEWOOD 6 GREATER GRAND CROSSING 6 ENGLEWOOD 6 GREATER GRAND CROSSING 6 GREATER GRAND CROSSING 6 GREATER GRAND CROSSING 6 WEST ENGLEWOOD 6 ENGLEWOOD 6 GREATER GRAND CROSSING 6 GREATER GRAND CROSSING 6 WEST ENGLEWOOD 6 GREATER GRAND CROSSING 6 ENGLEWOOD 6 GREATER GRAND CROSSING 6 WEST ENGLEWOOD 6 GREATER GRAND CROSSING 6 ENGLEWOOD 6 GREATER GRAND CROSSING 6 ENGLEWOOD 6 GREATER GRAND CROSSING | Unverified Verified Unverified Unverified Unverified Unverified Partially Verified Partially Verified Partially Verified Verified Unverified | | |
| 20-21-328-031-0000 20-21-319-010-0000 20-21-319-010-0000 20-21-315-005-0000 20-21-315-005-0000 20-21-315-005-0000 20-21-321-004-0000 20-21-321-004-0000 20-29-210-1108-0000 20-28-123-019-0000 20-28-123-019-0000 20-28-123-019-0000 20-28-123-019-0000 20-28-123-019-0000 20-28-208-018-0000 20-28-215-007-0000 20-28-215-0000 20-28-215-0000 20-28-215-0000 20-28-215-0000 20-28-215-0000 20-28-215-0000 20-28-23-010-0000 20-28-23-010-0000 20-28-23-010-0000 20-28-29-0000 20-28-29-0000 20-28-29-0000 20-28-29-0000 20-28-29-0000 20-28-29-0000 20-28-29-0000 20-28-29-0000 20-28-29-00000 20-28-29-0000 20-28-29-0000 20-28-15-025-0000 | 7036 S STEWART AVE 6909 S PARNELL AVE 7034 S WENTWORTH AVE 6909 S UNION AVE 627 W 68TH ST 7106 S NORMAL BLVD 7009 S HALSTED ST 7249 S CARPENTER ST 7118 S MORGAN ST 7412 S NORMAL AVE 7248 S MAY ST 117 W 73RD ST 7027 S PRINCETON AVE 7331 S HARVARD AVE 6916 S LOOMIS BLVD 7420 S VINCENNES AVE 6913 S RACINE AVE 7232 S HALSTED ST 7217 S VALE AVE 6933 S ELIZABETH ST 7441 S STEWART AVE 6824 S PEORIA ST 6824 S PEORIA ST 6829 S HARVARD AVE 7246 S PRINCETON AVE 7230 S RESPONSE TO THE STEWART AVE 6824 S PEORIA ST 6829 S HARVARD AVE 7246 S PRINCETON AVE 7213 S NORMAL BLVD 633 W 69TH ST | Owned by City | C1-2 RT-4 RT-4 RT-4 RT-4 RT-4 RT-4 RT-4 RS-3 RT-4 RS-3 RS-3 RT-4 RS-3 C1-2 RT-4 RS-3 RT-4 RT-4 RT-4 RT-4 RT-4 RT-4 RT-4 RT-4 | 6 WEST ENGLEWOOD 6 GREATER GRAND CROSSING 6 ENGLEWOOD 6 ENGLEWOOD 6 GREATER GRAND CROSSING 6 ENGLEWOOD 6 GREATER GRAND CROSSING 6 WEST ENGLEWOOD 6 GREATER GRAND CROSSING 6 WEST ENGLEWOOD 6 GREATER GRAND CROSSING 6 ENGLEWOOD 6 ENGLEWOOD | Unverified Partially Verified Unverified Unverified Partially Verified Partially Verified Partially Verified Partially Verified Unverified Partially Verified Unverified Partially Verified Unverified Partially Verified Unverified Partially Verified Unverified | | |
| 20-21-328-031-0000 20-21-319-010-0000 20-21-319-010-0000 20-21-315-005-0000 20-21-315-005-0000 20-21-302-020-0000 20-21-302-020-0000 20-21-321-004-0000 20-29-211-018-0000 20-29-211-018-0000 20-29-208-041-0000 20-28-208-018-0000 20-21-421-003-0000 20-28-217-007-0000 20-28-215-019-0000 20-28-215-019-0000 20-28-215-036-0000 20-28-211-003-0000 20-29-215-036-0000 20-28-211-003-0000 20-28-211-003-0000 20-28-211-003-0000 20-28-211-003-0000 20-28-211-003-0000 20-28-211-003-0000 20-28-211-003-0000 20-28-211-003-0000 20-28-211-003-0000 20-28-211-003-0000 20-28-211-003-0000 20-28-211-003-0000 20-28-211-003-0000 20-28-211-003-0000 20-28-21-003-0000 20-28-21-03-003-0000 20-28-21-03-003-0000 20-28-21-03-003-0000 20-27-03-003-0000 | 7036 S STEWART AVE 6903 S PARNELL AVE 7034 S WENTWORTH AVE 6909 S UNION AVE 627 W 68TH ST 7106 S NORMAL BLVD 7009 S HALSTED ST 7249 S CARPENTER ST 7018 S MORGAN ST 7412 S NORMAL AVE 7248 S MAY ST 117 W 73RD ST 7027 S PRINCETON AVE 7331 S HARVARD AVE 6916 S LOOMIS BLVD 7420 S VINCENNES AVE 6913 S RACINE AVE 7232 S HALSTED ST 7217 S YALE AVE 6933 S ELIZABETH ST 7441 S STEWART AVE 6824 S PEORIA ST 6829 S HARVARD AVE 7246 S PRINCETON AVE 7313 NORMAL BLVD 6734 S PEORIA ST 6746 S PENICETON AVE 7313 S NORMAL BLVD 6737 W 69TH ST | Owned by City | C1-2 RT-4 RT-4 RT-4 RT-4 RT-4 RT-4 RT-4 RT-4 | 6 WEST ENGLEWOOD 6 GREATER GRAND CROSSING 6 ENGLEWOOD 6 ENGLEWOOD 6 ERGATER GRAND CROSSING 6 ENGLEWOOD 6 ERGATER GRAND CROSSING 6 GREATER GRAND CROSSING 6 GREATER GRAND CROSSING 6 GREATER GRAND CROSSING 6 ENGLEWOOD 6 GREATER GRAND CROSSING 6 WEST ENGLEWOOD 6 GREATER GRAND CROSSING 6 ENGLEWOOD 6 GREATER GRAND CROSSING | Unverified Partially Verified Unverified Unverified Unverified Partially Verified Partially Verified Partially Verified Partially Verified Unverified Unverified Unverified Unverified Unverified Partially Verified Partially Verified Unverified | | |
| 20-21-328-031-0000 20-21-319-010-0000 20-21-319-010-0000 20-21-315-005-0000 20-21-302-020-0000 20-21-302-020-0000 20-21-302-020-0000 20-22-11-018-0000 20-29-211-018-0000 20-29-208-041-0000 20-28-123-019-0000 20-28-123-019-0000 20-28-217-007-0000 20-28-217-007-0000 20-28-217-007-0000 20-28-217-007-0000 20-28-217-007-0000 20-28-217-007-0000 20-28-217-007-0000 20-28-217-007-0000 20-29-215-036-0000 20-28-210-0000 20-28-210-0000 20-28-210-0000 20-28-210-0000 20-28-210-0000 20-28-210-0000 20-28-210-0000 20-28-210-0000 20-28-108-0000 20-28-108-0000 20-28-108-0000 20-28-108-0000 20-28-108-0000 20-28-108-0000 20-28-108-0000 20-28-108-000000 20-28-108-00000 20-28-108-0000000 20-28-108-000000000000000000000000000000 | 7036 S STEWART AVE 6930 S PARNELL AVE 7034 S WENTWORTH AVE 6909 S UNION AVE 627 W 68TH ST 7106 S NORMAL BLVD 7009 S HALSTED ST 7249 S CARPENTER ST 7018 S MORGAN ST 7412 S NORMAL AVE 7248 S MAY ST 117 W 73RD ST 7027 S PRINCETON AVE 7331 S HARVARD AVE 6913 S LORONIS BLVD 7420 S VINCENNES AVE 6913 S RACINE AVE 6913 S RACINE AVE 6933 S ELIZABETH ST 7217 S YALE AVE 6933 S ELIZABETH ST 7441 S STEWART AVE 6824 S PEORIA ST 6929 S HARVARD AVE 7133 S NORMAL BLVD 637 W 69TH ST 7513 S RHODES AVE 7532 S HALDETON AVE 7133 S NORMAL BLVD 637 W 69TH ST | Owned by City | C1-2 RT-4 RT-4 RT-4 RT-4 RT-4 RT-4 RT-4 RS-3 RT-4 RS-3 RT-4 RS-3 RT-4 RS-3 RT-4 RS-3 RT-4 RS-3 RT-4 RS-3 RT-4 RS-3 RT-4 RS-3 RT-4 RS-3 RT-4 RT-4 RS-3 RT-4 RT-4 RS-3 RT-4 RT-4 RS-3 RT-4 RT-4 RT-4 RT-4 RT-4 RT-4 RT-4 RT-4 | 6 WEST ENGLEWOOD 6 GREATER GRAND CROSSING 6 ENGLEWOOD 6 ENGLEWOOD 6 GREATER GRAND CROSSING 6 ENGLEWOOD 6 GREATER GRAND CROSSING 6 GREATER GRAND CROSSING 6 GREATER GRAND CROSSING 6 GREATER GRAND CROSSING 6 WEST ENGLEWOOD 6 GREATER GRAND CROSSING 6 ENGLEWOOD 6 GREATER GRAND CROSSING 6 WEST ENGLEWOOD 6 GREATER GRAND CROSSING 6 WEST ENGLEWOOD 6 GREATER GRAND CROSSING 6 ENGLEWOOD 6 GREATER GRAND CROSSING 6 GREATER GRAND CROSSING 6 ENGLEWOOD 6 GREATER GRAND CROSSING 6 ENGLEWOOD 6 GREATER GRAND CROSSING 6 ENGLEWOOD 6 GREATER GRAND CROSSING 6 GREATER GRAND CROSSING 6 ENGLEWOOD 6 GREATER GRAND CROSSING 6 GREATER GRAND CROSSING 6 GREATER GRAND CROSSING 6 ENGLEWOOD | Unverified Partially Verified Unverified Unverified Unverified Partially Verified Partially Verified Partially Verified Partially Verified Unverified | | |
| 20-21-328-031-0000 20-21-319-010-0000 20-21-319-010-0000 20-21-315-005-0000 20-21-315-005-0000 20-21-302-020-0000 20-21-321-004-0000 20-29-211-018-0000 20-29-211-018-0000 20-28-123-019-0000 20-28-123-019-0000 20-28-123-019-0000 20-28-123-019-0000 20-28-219-0000 20-28-219-0000 20-28-219-0000 20-28-219-0000 20-28-219-0000 20-28-219-0000 20-28-219-0000 20-28-219-0000 20-28-219-0000 20-28-219-0000 20-28-219-0000 20-28-219-0000 20-28-219-0000 20-28-219-0000 20-28-219-0000 20-28-219-0000 20-28-219-0000 20-28-29-024-0000 20-28-29-024-0000 20-28-119-005-0000 20-28-119-005-0000 20-28-119-005-0000 20-28-119-005-0000 20-28-119-005-0000 20-28-119-005-0000 20-28-119-005-0000 20-28-119-005-0000 20-28-119-005-0000 20-28-119-005-0000 20-28-119-005-0000 20-28-300-025-0000 20-28-119-055-0000 20-28-119-055-0000 20-29-109-055-0000 | 7036 S STEWART AVE 6909 S PARNELL AVE 7034 S WENTWORTH AVE 6909 S UNION AVE 627 W 68TH ST 7106 S NORMAL BLVD 7009 S HALSTED ST 7249 S CARPENTER ST 7118 S MORGAN ST 7412 S NORMAL AVE 7248 S MAY ST 117 W 73RD ST 7027 S PRINCETON AVE 7331 S HARVARD AVE 6916 S LOOMIS BLVD 7420 S VINCENNES AVE 6913 S RACINE AVE 7232 S HALSTED ST 7217 S YALE AVE 6933 S ELIZABETH ST 7441 S STEWART AVE 6824 S PEORIA ST 6824 S PEORIA ST 6929 S HARVARD AVE 7236 S PRINCETON AVE 7313 S RORMAL BLVD 637 W 69TH ST 513 S RORMAL BLVD 637 W 69TH ST | Owned by City | C1-2 RT-4 RT-4 RT-4 RT-4 RT-4 RT-4 RT-4 RS-3 RT-4 RS-3 RS-3 RT-4 RS-3 C1-2 C1-1 B1-2 RT-4 RS-3 RT-4 RS-3 RT-4 RS-3 RT-4 RS-3 RT-4 RS-3 RT-4 RT-4 RS-3 RT-4 RT-4 RS-3 RT-4 RS-3 RT-4 RT-4 RT-4 RT-4 RT-4 RT-4 RT-4 RT-4 | 6 WEST ENGLEWOOD 6 GREATER GRAND CROSSING 6 ENGLEWOOD 6 ERGLEWOOD 6 GREATER GRAND CROSSING 6 ENGLEWOOD 6 GREATER GRAND CROSSING 6 GREATER GRAND CROSSING 6 GREATER GRAND CROSSING 6 GREATER GRAND CROSSING 6 WEST ENGLEWOOD 6 GREATER GRAND CROSSING 6 ENGLEWOOD 6 GREATER GRAND CROSSING 6 WEST ENGLEWOOD 6 GREATER GRAND CROSSING 6 WEST ENGLEWOOD 6 GREATER GRAND CROSSING 6 WEST ENGLEWOOD 6 GREATER GRAND CROSSING 6 ENGLEWOOD 6 ENGLEWOOD 6 ENGLEWOOD 6 ENGLEWOOD 6 WEST ENGLEWOOD | Unverified Partially Verified Unverified Unverified Unverified Partially Verified Partially Verified Partially Verified Partially Verified Unverified Partially Verified Unverified Unverified Unverified Unverified Partially Verified Unverified Partially Verified Unverified Partially Verified Unverified Unverified Unverified | | |
| 20-21-328-031-0000 20-21-319-010-0000 20-21-319-010-0000 20-21-315-005-0000 20-21-315-005-0000 20-21-302-020-0000 20-21-302-020-0000 20-21-321-004-0000 20-29-211-018-0000 20-29-211-018-0000 20-29-208-041-0000 20-28-208-018-0000 20-21-421-003-0000 20-28-217-007-0000 20-28-217-007-0000 20-28-215-019-0000 20-28-225-019-0000 20-28-225-019-0000 20-28-221-003-0000 20-29-215-036-0000 20-28-211-003-0000 20-28-223-014-0000 20-28-223-014-0000 20-28-223-014-0000 20-28-23-015-0000 20-28-23-015-0000 20-28-300-025-0000 20-28-300-025-0000 20-28-300-025-0000 20-28-300-025-0000 20-29-315-024-0000 20-29-315-024-0000 20-29-315-025-0000 20-29-315-025-0000 20-29-315-024-0000 | 7036 S STEWART AVE 6903 S PARNELL AVE 7034 S WENTWORTH AVE 6909 S UNION AVE 627 W 68TH ST 7106 S NORMAL BLVD 7009 S HALSTED ST 7249 S CARPENTER ST 7018 S MORGAN ST 7412 S NORMAL AVE 7248 S MAY ST 117 W 73RD ST 7027 S PRINCETON AVE 7331 S HARVARD AVE 6916 S LOOMIS BLVD 7420 S VINCENNES AVE 6913 S RACINE AVE 7232 S HALSTED ST 7217 S YALE AVE 6933 S ELIZABETH ST 7441 S STEWART AVE 6824 S PEORIA ST 6829 S HARWARD AVE 7246 S PRINCETON AVE 7331 S NORMAL BLVD 633 S G S S S S S S S S S S S S S S S S S | Owned by City | C1-2 RT-4 RT-4 RT-4 RT-4 RT-4 RT-4 RT-4 RT-4 | 6 WEST ENGLEWOOD 6 GREATER GRAND CROSSING 6 ENGLEWOOD 6 GREATER GRAND CROSSING 6 GREATER GRAND CROSSING 6 GREATER GRAND CROSSING 6 GREATER GRAND CROSSING 6 ENGLEWOOD 6 GREATER GRAND CROSSING 6 ENGLEWOOD 6 GREATER GRAND CROSSING 6 ENGLEWOOD 6 GREATER GRAND CROSSING 6 WEST ENGLEWOOD 6 GREATER GRAND CROSSING 6 ENGLEWOOD 6 WEST ENGLEWOOD 6 WEST ENGLEWOOD 6 WEST ENGLEWOOD | Unverified Partially Verified Unverified Unverified Unverified Partially Verified Partially Verified Partially Verified Partially Verified Unverified Unverified Unverified Partially Verified Partially Verified Unverified | | |
| 20-21-328-031-0000 20-21-319-010-0000 20-21-319-010-0000 20-21-315-005-0000 20-21-302-020-0000 20-21-302-020-0000 20-21-321-004-0000 20-29-211-018-0000 20-29-211-018-0000 20-28-123-019-0000 20-28-123-019-0000 20-28-123-019-0000 20-28-123-019-0000 20-28-217-007-0000 20-28-217-007-0000 20-28-217-007-0000 20-28-217-007-0000 20-28-217-007-0000 20-28-217-007-0000 20-28-217-007-0000 20-28-217-007-0000 20-28-217-007-0000 20-28-211-003-0000 20-29-215-036-0000 20-28-210-0000 20-28-210-0000 20-28-210-0000 20-28-210-0000 20-28-210-0000 20-28-210-0000 20-28-20-0000 20-28-20-0000 20-28-20-0000 20-28-20-0000 20-28-20-0000 20-28-20-0000 20-28-20-0000 20-28-20-0000 20-28-20-0000 20-28-20-0000 20-28-20-0000 20-28-20-0000 20-28-20-0000 20-28-20-0000 20-28-20-0000 20-28-20-0000 20-28-20-0000 20-28-20-0000 20-28-20-0000 20-28-20-0000 | 7036 S STEWART AVE 6909 S PARNELL AVE 7034 S WENTWORTH AVE 6909 S UNION AVE 627 W 68TH ST 7106 S NORMAL BLVD 7009 S HALSTED ST 7249 S CARPENTER ST 7117 W 73RD ST 7117 W 73 | Owned by City | C1-2 RT-4 RT-4 RT-4 RT-4 RT-4 RT-4 RT-4 RS-3 RT-4 RS-3 RS-3 RT-4 RS-3 C1-2 C1-1 B1-2 RT-4 RS-3 RT-4 RS-3 RT-4 RS-3 RT-4 RS-3 RT-4 RS-3 RT-4 RT-4 RS-3 RT-4 RT-4 RS-3 RT-4 RS-3 RT-4 RT-4 RT-4 RT-4 RT-4 RT-4 RT-4 RT-4 | 6 WEST ENGLEWOOD 6 GREATER GRAND CROSSING 6 ENGLEWOOD 6 ENGLEWOOD 6 GREATER GRAND CROSSING 6 ENGLEWOOD 6 GREATER GRAND CROSSING 6 GREATER GRAND CROSSING 6 GREATER GRAND CROSSING 6 GREATER GRAND CROSSING 6 WEST ENGLEWOOD 6 GREATER GRAND CROSSING 6 ENGLEWOOD 6 GREATER GRAND CROSSING 6 GREATER GRAND CROSSING 6 ENGLEWOOD 6 GREATER GRAND CROSSING 6 WEST ENGLEWOOD 6 GREATER GRAND CROSSING 6 WEST ENGLEWOOD 6 GREATER GRAND CROSSING 6 ENGLEWOOD | Unverified Verified | | |
| 20-21-328-031-0000 20-21-319-010-0000 20-21-319-010-0000 20-21-315-005-0000 20-21-315-005-0000 20-21-302-020-0000 20-21-302-020-0000 20-21-321-004-0000 20-29-211-018-0000 20-29-211-018-0000 20-29-208-041-0000 20-28-208-018-0000 20-21-421-003-0000 20-28-217-007-0000 20-28-217-007-0000 20-28-215-019-0000 20-28-225-019-0000 20-28-225-019-0000 20-28-221-003-0000 20-29-215-036-0000 20-28-211-003-0000 20-28-223-014-0000 20-28-223-014-0000 20-28-223-014-0000 20-28-23-015-0000 20-28-23-015-0000 20-28-300-025-0000 20-28-300-025-0000 20-28-300-025-0000 20-28-300-025-0000 20-29-315-024-0000 20-29-315-024-0000 20-29-315-025-0000 20-29-315-025-0000 20-29-315-024-0000 | 7036 S STEWART AVE 6903 S PARNELL AVE 7034 S WENTWORTH AVE 6909 S UNION AVE 627 W 68TH ST 7106 S NORMAL BLVD 7009 S HALSTED ST 7249 S CARPENTER ST 7018 S MORGAN ST 7412 S NORMAL AVE 7248 S MAY ST 117 W 73RD ST 7027 S PRINCETON AVE 7331 S HARVARD AVE 6916 S LOOMIS BLVD 7420 S VINCENNES AVE 6913 S RACINE AVE 7232 S HALSTED ST 7217 S YALE AVE 6933 S ELIZABETH ST 7441 S STEWART AVE 6824 S PEORIA ST 6829 S HARWARD AVE 7246 S PRINCETON AVE 7331 S NORMAL BLVD 633 S G S S S S S S S S S S S S S S S S S | Owned by City | C1-2 RT-4 RT-4 RT-4 RT-4 RT-4 RT-4 RT-4 R5-3 RT-4 R5-3 RT-4 R5-3 RT-4 R5-3 RT-4 R5-3 RT-4 R5-3 RT-4 R5-3 RT-4 R5-3 RT-4 R5-3 RT-4 R5-3 RT-4 R5-3 RT-4 R5-3 RT-4 R5-3 RT-4 R5-3 RT-4 R5-3 RT-4 R5-3 RT-4 R5-3 RT-4 R5-3 RT-4 R5-3 RT-4 R5-3 RT-4 R5-3 RT-4 R5-3 RT-4 R5-3 RT-4 R5-3 RT-4 R5-3 RT-4 R5-3 RT-4 R5-3 RT-4 R5-3 RT-4 R5-3 RT-4 R5-3 RT-4 R5-3 RT-4 R5-3 RT-4 R5-3 RT-4 R5-3 RT-4 R5-3 RT-4 R5-3 RT-4 R5-3 RT-4 R5-3 RT-4 R5-3 RT-4 R5-3 RT-4 R5-3 RT-4 R5-3 RT-4 R5-3 RT-4 R5-3 RT-4 R5-3 RT-4 R5-3 RT-4 R5-3 RT-4 R5-3 RT-4 R5-3 RT-4 R5-3 RT-4 R5-3 RT-4 R5-3 RT-4 R5-3 RT-4 R5-3 RT-4 R5-3 RT-4 R5-3 RT-4 R5-3 RT-4 R5-3 RT-4 R5-3 RT-4 R5-3 RT-4 R5-3 RT-4 R5-3 RT-4 R5-3 RT-4 R5-3 RT-4 R5-3 RT-4 R5-3 RT-4 R5-3 RT-4 R5-3 RT-4 R5-3 RT-4 R5-3 RT-4 R5-3 RT-4 R5-3 RT-4 R5-3 RT-4 R5-3 RT-4 R5-3 RT-4 R5-3 RT-4 R5-3 RT-4 R5-3 RT-4 R5-3 RT-4 R5-3 RT-4 R5-3 RT-4 R5-3 RT-4 R5-3 RT-4 R5-3 RT-4 R5-3 RT-4 R5-3 RT-4 R5-3 RT-4 R5-3 RT-4 R5-3 RT-4 R5-3 RT-4 R5-3 RT-4 R5-3 RT-4 R5-3 RT-4 R5-3 RT-4 R5-3 RT-4 R5-3 RT-4 R5-3 RT-4 R5-3 RT-4 R5-3 RT-4 R5-3 RT-4 R5-3 RT-4 R5-3 RT-4 R5-3 RT-4 R5-3 RT-4 R5-3 R5-3 R5-3 R5-3 R5-3 R5-3 R5-3 R5-3 | 6 WEST ENGLEWOOD 6 GREATER GRAND CROSSING 6 ENGLEWOOD 6 GREATER GRAND CROSSING 6 GREATER GRAND CROSSING 6 GREATER GRAND CROSSING 6 GREATER GRAND CROSSING 6 ENGLEWOOD 6 GREATER GRAND CROSSING 6 ENGLEWOOD 6 GREATER GRAND CROSSING 6 ENGLEWOOD 6 GREATER GRAND CROSSING 6 WEST ENGLEWOOD 6 GREATER GRAND CROSSING 6 ENGLEWOOD 6 WEST ENGLEWOOD 6 WEST ENGLEWOOD 6 WEST ENGLEWOOD | Unverified Partially Verified Unverified Unverified Unverified Partially Verified Partially Verified Partially Verified Partially Verified Unverified Unverified Unverified Partially Verified Partially Verified Unverified | | |
| 20-21-328-031-0000 20-21-319-010-0000 20-21-319-010-0000 20-21-315-005-0000 20-21-315-005-0000 20-21-315-005-0000 20-21-321-004-0000 20-29-211-018-0000 20-29-211-018-0000 20-28-123-019-0000 20-28-123-019-0000 20-28-123-019-0000 20-28-123-019-0000 20-28-213-019-0000 20-28-213-019-0000 20-28-213-019-0000 20-28-213-019-0000 20-28-213-019-0000 20-28-213-019-0000 20-28-213-019-0000 20-28-213-019-0000 20-28-213-019-0000 20-28-213-019-0000 20-28-213-019-0000 20-28-213-019-0000 20-28-213-019-0000 20-28-213-019-0000 20-28-213-019-0000 20-28-213-019-0000 20-28-309-025-0000 20-21-315-025-0000 20-21-315-025-0000 20-21-315-025-0000 20-21-315-025-0000 20-21-315-025-0000 20-21-315-025-0000 20-28-123-000-0000 20-28-123-000-0000 20-28-123-000-0000 20-28-123-000-0000 20-28-123-008-0000 | 7036 S STEWART AVE 6909 S PARNELL AVE 7034 S WENTWORTH AVE 6909 S UNION AVE 627 W 68TH ST 7106 S NORMAL BLVD 7009 S HALSTED ST 7249 S CARPENTER ST 7112 S NORMAL BLVD 7249 S CARPENTER ST 7117 W 73RD ST 7117 W 73RD ST 71027 S PRINCETON AVE 7331 S HARVARD AVE 6916 S LOOMIS BLVD 7420 S VINCENNES AVE 6913 S RACINE AVE 7232 S HALSTED ST 7217 S YALE AVE 6933 S ELIZABETH ST 7441 S STEWART AVE 6824 S PEORIA ST 7412 S STEWART AVE 6824 S PEORIA ST 7413 S NORMAL BLVD 637 W 69TH ST 7513 S RHODES AVE 7532 S EMERALD AVE 7132 S REMERALD AVE 7133 S RORMAL BLVD 637 W 69TH ST 7513 S RHODES AVE 7122 S RACINE AVE 641 W 69TH ST 6717 S SANGAMON ST 7427 S PARNELL AVE | Owned by City | C1-2 RT-4 RT-4 RT-4 RT-4 RT-4 RT-4 RT-4 RS-3 RT-4 RS-3 RT-4 RS-3 C1-2 C1-1 B1-2 RT-4 RS-3 RT-4 RS-3 RT-4 RS-3 RT-4 RS-3 RT-4 RS-3 RT-4 RS-3 RT-4 RS-3 RT-4 RS-3 RT-4 RS-3 RT-4 RS-3 RT-4 RS-3 RT-4 RS-3 RT-4 RS-3 RT-4 RS-3 RT-4 RS-3 RT-4 RS-3 RT-4 RS-3 RT-4 RS-3 RT-4 RS-3 RT-4 RS-3 RT-4 RS-3 RT-4 RS-3 RT-4 RS-3 RT-4 RS-3 RT-4 RS-3 RT-4 RS-3 RT-4 RS-3 RT-4 RS-3 RT-4 RS-3 RT-4 RS-3 RT-4 RS-3 RT-4 RS-3 RT-4 RS-3 RT-4 RS-3 RT-4 RS-3 RT-4 RS-3 RT-4 RS-3 RT-4 RS-3 RT-4 RS-3 RT-4 RS-3 RT-4 RS-3 RT-4 RS-3 RT-4 RS-3 RT-4 RS-3 RT-4 RS-3 RT-4 RS-3 RT-4 RS-3 RT-4 RS-3 RT-4 RS-3 RT-4 RS-3 RT-4 RS-3 RT-4 RS-3 RT-4 RS-3 RT-4 RS-3 RT-4 RS-3 RT-4 RS-3 RT-4 RS-3 RT-4 RS-3 RT-4 RT-4 RT-4 RT-4 RT-4 RT-4 RT-4 RT-4 | 6 WEST ENGLEWOOD 6 GREATER GRAND CROSSING 6 ENGLEWOOD 6 GREATER GRAND CROSSING 6 GREATER GRAND CROSSING 6 GREATER GRAND CROSSING 6 GREATER GRAND CROSSING 6 ENGLEWOOD 6 GREATER GRAND CROSSING 6 GREATER GRAND CROSSING 6 ENGLEWOOD 6 GREATER GRAND CROSSING 6 GREATER GRAND CROSSING 6 ENGLEWOOD 6 GREATER GRAND CROSSING 6 ENGLEWOOD | Unverified Partially Verified Unverified Unverified Unverified Partially Verified Partially Verified Partially Verified Partially Verified Unverified Partially Verified Unverified | | |
| 20-21-328-031-0000 20-21-319-010-0000 20-21-319-010-0000 20-21-315-005-0000 20-21-315-005-0000 20-21-302-020-0000 20-21-321-004-0000 20-29-211-018-0000 20-29-211-018-0000 20-29-211-018-0000 20-29-208-041-0000 20-28-208-018-0000 20-28-218-018-0000 20-28-218-019-0000 20-28-217-007-0000 20-28-215-019-0000 20-28-215-036-0000 20-28-215-036-0000 20-28-211-003-0000 20-28-211-003-0000 20-28-211-003-0000 20-28-211-003-0000 20-28-211-003-0000 20-28-211-003-0000 20-28-211-003-0000 20-28-213-003-0000 20-28-23-014-0000 20-28-23-014-0000 20-28-300-025-0000 20-28-300-025-0000 20-28-310-034-0000 20-28-310-034-0000 20-28-310-034-0000 20-28-310-034-0000 20-28-310-034-0000 20-28-310-034-0000 20-28-310-034-0000 20-28-310-034-0000 20-28-310-034-0000 20-28-310-034-0000 20-28-311-034-0000 20-28-313-034-0000 20-28-313-034-0000 20-28-313-034-0000 20-28-313-034-0000 20-28-313-034-0000 20-28-313-034-0000 20-28-313-034-0000 20-28-313-003-0000 | 7036 S STEWART AVE 6903 S PARNELL AVE 7034 S WENTWORTH AVE 6909 S UNION AVE 627 W 68TH ST 7106 S NORMAL BLVD 7009 S HALSTED ST 7249 S CARPENTER ST 7018 S MORGAN ST 7412 S NORMAL AVE 7248 S MAY ST 117 W 73RD ST 7027 S PRINCETON AVE 7331 S HARVARD AVE 6916 S LOOMIS BLVD 7420 S VINCENNES AVE 6913 S RACINE AVE 7232 S HALSTED ST 7217 S YALE AVE 6933 S ELIZABETH ST 7441 S STEWART AVE 6824 S PEORIA ST 6829 S HARVARD AVE 7213 S NORMAL BLVD 6737 S SELIZABETH ST 7441 S STEWART AVE 6824 S PEORIA ST 6824 S PEORIA ST 6829 S HARVARD AVE 7213 S NORMAL BLVD 637 W 69TH ST 7513 S RHODES AVE 7532 S EMERALD AVE 7122 S RACINE AVE 641 W 69TH ST 7513 S RHODES AVE 641 W 69TH ST 7513 S SANGAMON ST 7427 S SANGAMON ST 7427 S PARNELL AVE | Owned by City | C1-2 RT-4 RT-4 RT-4 RT-4 RT-4 RT-4 RT-4 RS-3 RS-3 RS-3 RS-3 RS-3 RS-3 RS-3 RT-4 RT-4 RT-4 RT-4 RS-3 RT-4 RT-4 RT-4 RS-3 RT-4 RT-4 RT-4 RT-4 RT-4 RT-4 RT-4 RT-4 | 6 WEST ENGLEWOOD 6 GREATER GRAND CROSSING 6 ENGLEWOOD 6 GREATER GRAND CROSSING 6 GREATER GRAND CROSSING 6 GREATER GRAND CROSSING 6 GREATER GRAND CROSSING 6 ENGLEWOOD 6 ENGLEWOOD 6 GREATER GRAND CROSSING 6 ENGLEWOOD 6 ENGLEWOOD 6 ENGLEWOOD 6 ENGLEWOOD 6 ENGLEWOOD 6 ENGLEWOOD 6 GREATER GRAND CROSSING 6 ENGLEWOOD 6 ENGLEWOOD 6 GREATER GRAND CROSSING | Unverified Partially Verified Unverified Unverified Unverified Partially Verified Partially Verified Partially Verified Partially Verified Unverified Partially Verified Unverified | | |

| 20-29-215-035-0000 20-20-321-019-0000 | | | | | | |
|---------------------------------------------------------------------------------------------------------------------------------------------------------------------------------------------------------------------------------------------------------------------------------------------------------------------------------------------------------------------------------------------------------------------------------------------------------------------------------------------------------------------------------------------------------------------------------------------------------------------------------------------------------------------------------------------------------------------------------------------------------------------------------------------------------------------------------------------------------------------------------------------------------------------------|------------------------------------------------------------------------------------------------------------------------------------------------------------------------------------------------------------------------------------------------------------------------------------------------------------------------------------------------------------------------------------------------------------------------------------------------------------------------------------------------------------------------------------------------------------------------------------------------------------------------------------------------------------------------------|---------------------------------------------------------------------------------------------------------------------------------------------------------------------------------------------------------------------------------------------------------------------------------------------------------------------------------------------------------------------------------------------------------------------------------------------------------------------------------------------------------------------------------------------------------------------------------------------------------------------------------------------------------------------------------------------------------------------------------------------------------------------------------------------------------------------------------------------------------------------------------------------------------------------------------|--------------------------------------------------------------------------------------------------------------------------------------------------------------------------------------|--------------------------------------------------------------------------------------------------------------------------------------------------------------------------------------------------------------------------------------------------------------------------------------------------------------------------------------------------------------------------------------------------------------------------------------------------------------------------------------------------------------------------------------------------------------------------------------------------------------------------------------------------------------------------------------------------------------------------------------------------------------------------------------------------------------------------------------------------------------------------------------------------------------|---------------------------------------------------------------------------------------------------------------------------------------------------------------------------------------------------------------------------------------------------------------------------------------------------------------------------------------------------------------------------------------------------------------------------------------------------------------------------------------------------------------------------------------------------------------------------------------------------------------------------------------------------------|--------|
| | 7230 S HALSTED ST | Owned by City - | B1-2 | 6 ENGLEWOOD | Partially Verified | |
| | 6947 S ADA ST | Owned by City - | RS-3 | 6 WEST ENGLEWOOD | Unverified | |
| 20-21-325-012-0000 | 7038 S PARNELL AVE | Owned by City - | RT-4 | 6 ENGLEWOOD | Partially Verified | |
| 20-29-109-048-0000 | 1230 W 72ND ST | Owned by City - | RS-2 | 6 WEST ENGLEWOOD | Unverified | |
| 20-28-309-001-0000 | 7603 S UNION AVE | Owned by City - | RS-3 | 6 AUBURN GRESHAM | Partially Verified | |
| 20-21-310-014-0000 | 6836 S PARNELL AVE | Owned by City - | RT-4 | 6 ENGLEWOOD | Partially Verified | |
| 20-29-215-008-0000 | 7221 S GREEN ST | Owned by City - | RS-3 | 6 ENGLEWOOD | Unverified | |
| 20-21-307-019-0000 | 6800 S UNION AVE | Owned by City - | RT-4 | 6 ENGLEWOOD | Unverified | |
| 20-20-323-033-0000 | 6948 S RACINE AVE | Owned by City - | B1-1 | 6 WEST ENGLEWOOD | Partially Verified | |
| 20-21-412-010-0000 | 6931 S HARVARD AVE | Owned by City - | RT-4 | 6 GREATER GRAND CROSSING | Unverified | _ |
| 20-21-310-007-0000 | 6821 S PARNELL AVE | Owned by City - | RT-4 | 6 ENGLEWOOD | Unverified | _ |
| 20-28-123-002-0000 | 7405 S PARNELL AVE | Owned by City - | RS-3 | 6 ENGLEWOOD | Unverified | |
| 20-20-419-012-0000 | 6913 S CARPENTER ST | Owned by City - | RS-3 | 6 ENGLEWOOD | Unverified | |
| 20-22-300-027-0000 | 6736 S WABASH AVE | Owned by City - | RS-3 | 6 GREATER GRAND CROSSING | Unverified | _ |
| 20-21-422-002-0000 | 7003 S YALE AVE | Owned by City - | RT-4 | 6 GREATER GRAND CROSSING | Partially Verified | |
| 20-20-407-019-0000 | 841 W 68TH ST | Owned by City - | RS-3 | 6 ENGLEWOOD | Partially Verified | |
| 20-21-314-005-0000 | 6856 S EMERALD AVE | Owned by City - | B3-2 | 6 ENGLEWOOD | Partially Verified | |
| 20-21-326-001-0000 | 7003 S PARNELL AVE | | RT-4 | 6 ENGLEWOOD | Partially Verified | |
| 20-21-411-003-0000 | 6913 S STEWART AVE | Owned by City - Owned by City - | RT-4 | 6 ENGLEWOOD | Partially Verified | |
| 20-21-411-003-0000 | 6942 S LOOMIS BLVD | | RS-3 | 6 WEST ENGLEWOOD | Partially Verified | |
| 20-22-312-029-0000 | 19 E 69TH ST | Owned by City - Owned by City - | RS-3 | 6 GREATER GRAND CROSSING | Unverified | |
| 20-28-306-025-0000 | 7538 S STEWART AVE | Owned by City - | RT-4 | 6 GREATER GRAND CROSSING | Unverified | |
| 20-29-109-034-0000 | 1264 W 72ND ST | Owned by City - | RS-2 | 6 WEST ENGLEWOOD | Unverified | |
| 20-21-414-022-0000 | 6924 S WENTWORTH AVE | Owned by City - | PD 137 | 6 GREATER GRAND CROSSING | Partially Verified | |
| 20-21-316-028-0000 | 6938 S WALLACE ST | Owned by City - | RS-3 | 6 ENGLEWOOD | Unverified | |
| 20-29-202-043-0000 | 7150 S CARPENTER ST | Owned by City - | RS-3 | 6 ENGLEWOOD | Partially Verified | |
| 20-28-109-009-0000 | 7225 S EMERALD AVE | Owned by City - | RS-3 | 6 ENGLEWOOD | Unverified | |
| 20-20-321-021-0000 | 6951 S ADA ST | Owned by City - | RS-3 | 6 WEST ENGLEWOOD | Unverified | |
| 20-21-315-008-0000 | 6915 S UNION AVE | Owned by City - | RS-3 | 6 ENGLEWOOD | Unverified | |
| 20-22-306-037-0000 | 6846 S WABASH AVE | Owned by City - | RS-3 | 6 GREATER GRAND CROSSING | Partially Verified | |
| 20-22-308-037-0000 | 6818 S PARNELL AVE | Owned by City - | RT-4 | 6 ENGLEWOOD | Partially Verified | - |
| 20-29-119-006-0000 | 1267 W 72ND PL | Owned by City - | RS-2 | 6 WEST ENGLEWOOD | Unverified | |
| | | | | | Unverified | |
| 20-21-314-013-0000 20-28-108-011-0000 | 6935 S EMERALD AVE 7227 S HALSTED ST | Owned by City - Owned by City - | RS-3 B1-2 | 6 ENGLEWOOD 6 ENGLEWOOD | Unverified | - |
| | 6960 S ST LAWRENCE AVE | | | | | - |
| 20-22-416-019-0000 | 7251 S CARPENTER ST | Owned by City - | M1-2 | 6 GREATER GRAND CROSSING 6 ENGLEWOOD | Partially Verified Unverified | - |
| 20-29-211-019-0000 | | Owned by City - Owned by City - | RS-3 RT-4 | 6 GREATER GRAND CROSSING | Partially Verified | - |
| 20-21-424-007-0000 | 7000 S VINCENNES AVE | | RT-4 | | | - |
| 20-21-328-019-0000 | 7055 S EGGLESTON AVE | Owned by City - | | 6 ENGLEWOOD | Unverified | - |
| 20-21-408-039-0000 | 6854 S LAFAYETTE AVE | Owned by City - | C1-2 | 6 GREATER GRAND CROSSING | Partially Verified | - |
| 20-21-414-024-0000 | 6936 S WENTWORTH AVE | Owned by City - | C1-2 | 6 GREATER GRAND CROSSING | Partially Verified | - |
| 20-20-407-045-0000 | 6758 S HALSTED ST | Owned by City - | B3-2 | 6 ENGLEWOOD | Unverified | - |
| 20-28-208-012-0000 | 7243 S STEWART AVE | Owned by City - | RT-4 | 6 GREATER GRAND CROSSING | Unverified | - |
| 20-21-327-023-0000 | 7014 S EGGLESTON AVE | Owned by City - | RT-4 | 6 ENGLEWOOD | Unverified | - |
| 20-29-211-021-0000 | 7255 S CARPENTER ST | Owned by City - | RS-3 | 6 ENGLEWOOD | Unverified | - |
| 20-21-319-009-0000 | 6933 S NORMAL BLVD | Owned by City - | RT-4 | 6 ENGLEWOOD | Partially Verified | - |
| 20-21-413-033-0000 | 6920 S PRINCETON AVE | Owned by City - | PD 137 | 6 GREATER GRAND CROSSING | Unverified | - |
| 20-28-108-008-0000 | 7221 S HALSTED ST | Owned by City - | B1-2 | 6 ENGLEWOOD | Unverified | - |
| 20-21-310-016-0000 | 6810 S PARNELL AVE | Owned by City - | RT-4 RS-3 | 6 ENGLEWOOD 6 ENGLEWOOD | Unverified Unverified | - |
| 20-20-417-010-0000 | 6923 S MAY ST | Owned by City - | | | | - |
| 20-20-226-045-0000 20-20-406-038-0000 | 1032 W MARQUETTE RD 6740 S PEORIA ST | Owned by City - Owned by City - | RS-3 RS-3 | 6 ENGLEWOOD | Unverified | - |
| | | | | 6 ENGLEWOOD | Partially Verified | - |
| 20-29-214-038-0000 | 7236 S GREEN ST | Owned by City - | RS-3 | 6 ENGLEWOOD | Unverified | - |
| 20-28-108-017-0000 | 7247 S HALSTED ST | Owned by City - | B1-2 | 6 ENGLEWOOD | Unverified | - |
| 20-28-100-034-0000 | 7144 S EMERALD AVE | Owned by City - | RS-3 | 6 ENGLEWOOD | Partially Verified | - |
| 20-20-431-003-0000 | 7007 S GREEN ST | Owned by City - | RT-4 | 6 ENGLEWOOD | Unverified | - |
| 20-21-422-004-0000 | 7005 S YALE AVE | Owned by City - | RT-4 | 6 GREATER GRAND CROSSING | Partially Verified | - |
| 25-03-214-006-0000 | 617 E 88TH PL | Owned by City - | RS-2 | 6 CHATHAM | Unverified | - |
| 20-29-215-040-0000 | 7246 S HALSTED ST | Owned by City - | B1-2 | 6 ENGLEWOOD | Unverified | - |
| 20-21-321-005-0000 | 7011 S HALSTED ST | Owned by City - | B1-2 | 6 ENGLEWOOD | Partially Verified | - |
| 20-21-420-010-0000 | 335 W 70TH ST | Owned by City - | M1-2 | 6 GREATER GRAND CROSSING | Partially Verified | - |
| 20-29-207-021-0000 | 7153 S GREEN ST | Owned by City - | RS-3 | 6 ENGLEWOOD | Partially Verified | - |
| 20-29-215-026-0000 | 7204 S HALSTED ST | Owned by City - | B1-2 | 6 ENGLEWOOD | Unverified | - |
| 20-20-417-034-0000 | 6930 S ABERDEEN ST 7427 S LANGLEY AVE | Owned by City - | RS-3 | 6 ENGLEWOOD | Unverified | - |
| 20-27-230-011-0000 | | Owned by City - | RS-3 RT-4 | 6 GREATER GRAND CROSSING | Partially Verified | - |
| 20-28-105-002-0000 | 7111 S PARNELL AVE | Owned by City - | | 6 ENGLEWOOD 6 ENGLEWOOD | Partially Verified Unverified | - |
| 20-21-306-013-0000 20-21-324-036-0000 | 6839 S HALSTED ST 7048 S WALLACE ST | Owned by City - Owned by City - | B1-2 RS-3 | 6 ENGLEWOOD | Partially Verified | - |
| 20-21-324-036-0000 | 7352 S STEWART AVE | Owned by City - | RT-4 | | | - |
| 20-20-321-022-0000 | 6953 S ADA ST | | 171-4 | | | |
| | | | pc o | 6 ENGLEWOOD | Unverified | |
| | 701E C ELIZADETH CT | Owned by City - | RS-3 | 6 WEST ENGLEWOOD | Partially Verified | - - |
| 20-20-331-006-0000 | 7015 S ELIZABETH ST 6915 S MAY ST | Owned by City - | RS-3 | 6 WEST ENGLEWOOD 6 WEST ENGLEWOOD | Partially Verified Unverified | |
| 20-20-331-006-0000 20-20-417-006-0000 | 6915 S MAY ST | Owned by City - Owned by City - | RS-3 RS-3 | 6 WEST ENGLEWOOD 6 WEST ENGLEWOOD 6 ENGLEWOOD | Partially Verified Unverified Unverified | |
| 20-20-331-006-0000 20-20-417-006-0000 20-20-319-040-0000 | 6915 S MAY ST 6942 S LOOMIS BLVD | Owned by City - Owned by City - Owned by City - | RS-3 RS-3 RS-3 | 6 WEST ENGLEWOOD 6 WEST ENGLEWOOD 6 ENGLEWOOD 6 WEST ENGLEWOOD | Partially Verified Unverified Unverified Unverified | |
| 20-20-331-006-0000 20-20-417-006-0000 20-20-319-040-0000 20-21-323-027-0000 | 6915 S MAY ST 6942 S LOOMIS BLVD 7012 S LOWE AVE | Owned by City - Owned by City - Owned by City - Owned by City - | RS-3 RS-3 | 6 WEST ENGLEWOOD 6 WEST ENGLEWOOD 6 ENGLEWOOD 6 WEST ENGLEWOOD 6 ENGLEWOOD | Partially Verified Unverified Unverified Unverified Unverified | |
| 20-20-331-006-0000 20-20-417-006-0000 20-20-319-040-0000 | 6915 S MAY ST 6942 S LOOMIS BLVD 7012 S LOWE AVE 6955 S MAY ST | Owned by City - | RS-3 RS-3 RS-3 RS-3 | 6 WEST ENGLEWOOD 6 WEST ENGLEWOOD 6 ENGLEWOOD 6 WEST ENGLEWOOD | Partially Verified Unverified Unverified Unverified | |
| 20-20-331-006-0000 20-20-417-006-0000 20-20-319-040-0000 20-21-323-027-0000 20-20-417-021-0000 20-21-411-035-0000 | 6915 S MAY ST 6942 S LOOMIS BLVD 7012 S LOWE AVE 6955 S MAY ST 6948 S HARVARD AVE | Owned by City - | RS-3 RS-3 RS-3 RS-3 RS-3 RT-4 | 6 WEST ENGLEWOOD 6 WEST ENGLEWOOD 6 WEST ENGLEWOOD 6 WEST ENGLEWOOD 6 ENGLEWOOD 6 ENGLEWOOD 6 ENGLEWOOD | Partially Verified Unverified Unverified Unverified Unverified Unverified Unverified | |
| 20-20-331-006-0000 20-20-417-006-0000 20-20-319-040-0000 20-21-323-027-0000 20-20-417-021-0000 | 6915 S MAY ST 6942 S LOOMIS BLVD 7012 S LOWE AVE 6955 S MAY ST 6948 S HARVARD AVE 6735 S STEWART AVE | Owned by City - | RS-3 RS-3 RS-3 RS-3 RS-3 RT-4 RT-4 | 6 WEST ENGLEWOOD 6 WEST ENGLEWOOD 6 ENGLEWOOD 6 WEST ENGLEWOOD 6 ENGLEWOOD 6 ENGLEWOOD 6 ENGLEWOOD 6 ENGLEWOOD 6 ENGLEWOOD 6 ENGLEWOOD | Partially Verified Unverified Unverified Unverified Unverified Unverified | |
| 20-20-331-006-0000 20-20-417-006-0000 20-20-319-040-0000 20-21-323-027-0000 20-20-417-021-0000 20-21-411-035-0000 20-21-400-041-0000 20-28-122-003-0000 | 6915 S MAY ST 6942 S LOOMIS BLVD 7012 S LOWE AVE 6955 S MAY ST 6948 S HARVARD AVE 6735 S STEWART AVE 7404 S PARNELL AVE | Owned by City - | RS-3 RS-3 RS-3 RS-3 RS-3 RT-4 RT-4 RS-3 | 6 WEST ENGLEWOOD 6 WEST ENGLEWOOD 6 ENGLEWOOD 6 WEST ENGLEWOOD 6 ENGLEWOOD | Partially Verified Unverified Unverified Unverified Unverified Unverified Unverified Unverified Unverified | |
| 20-20-331-006-0000 20-20-417-006-0000 20-20-319-040-0000 20-21-323-027-0000 20-20-417-021-0000 20-21-411-035-0000 20-21-400-041-0000 20-28-122-003-0000 20-20-323-005-0000 | 6915 S MAY ST 6942 S LOOMIS BLVD 7012 S LOWE AVE 6955 S MAY ST 6948 S HARVARD AVE 6735 S STEWART AVE 7404 S PARNELL AVE 6917 S ELIZABETH ST | Owned by City | RS-3 RS-3 RS-3 RS-3 RS-3 RT-4 RT-4 RS-3 RS-3 | 6 WEST ENGLEWOOD 6 WEST ENGLEWOOD 6 ENGLEWOOD 6 WEST ENGLEWOOD 6 WEST ENGLEWOOD 6 WEST ENGLEWOOD | Partially Verified Unverified Partially Verified | |
| 20-20-331-006-0000 20-20-417-005-0000 20-20-319-040-0000 20-21-323-027-0000 20-20-417-021-0000 20-21-410-355-0000 20-21-410-0010 20-28-122-003-0000 20-27-228-025-0000 20-27-228-025-0000 | 6915 S MAY ST 6942 S LOOMIS BLVD 7012 S LOWE AVE 6955 S MAY ST 6948 S HARVARD AVE 6735 S STEWART AVE 7404 S PARNELL AVE | Owned by City | RS-3 RS-3 RS-3 RS-3 RS-3 RT-4 RT-4 RS-3 | 6 WEST ENGLEWOOD 6 WEST ENGLEWOOD 6 ENGLEWOOD 6 WEST ENGLEWOOD 6 OWEST ENGLEWOOD 6 WEST ENGLEWOOD 6 GREATER GRAND CROSSING | Partially Verified Unverified Unverified Unverified Unverified Unverified Unverified Unverified Unverified | |
| 20-20-331-006-0000 20-20-417-005-0000 20-20-419-040-0000 20-21-323-027-0000 20-20-417-021-0000 20-21-411-035-0000 20-21-400-041-0000 20-28-122-003-0000 20-20-323-005-0000 20-27-228-020-0000 20-21-306-009-0000 | 6915 S MAY ST 6942 S LOOMIS BLVD 7012 S LOWE AVE 6955 S MAY ST 6948 S HARVARD AVE 6735 S STEWART AVE 7404 S PARNELL AVE 6917 S ELIZABETH ST 7406 S CHAMPLAIN AVE 6831 S HALSTED ST | Owned by City - | RS-3 RS-3 RS-3 RS-3 RS-3 RT-4 RT-4 RS-3 RS-3 RS-3 B1-2 | 6 WEST ENGLEWOOD 6 WEST ENGLEWOOD 6 ENGLEWOOD 6 WEST ENGLEWOOD 6 GEGEWOOD 6 WEST ENGLEWOOD 6 GREATER GRAND CROSSING 6 ENGLEWOOD | Partially Verified Unverified Unverified Unverified Unverified Unverified Unverified Unverified Unverified Unverified Partially Verified Partially Verified Unverified Unverified | |
| 20-20-331-006-0000 20-20-417-006-0000 20-20-319-040-0000 20-21-323-027-0000 20-21-411-035-0000 20-21-411-035-0000 20-21-400-041-0000 20-28-122-003-0000 20-27-228-020-0000 20-27-228-020-0000 20-28-107-017-0000 | 6915 S MAY ST 6942 S LOOMIS BLVD 7012 S LOWE AVE 6955 S MAY ST 6948 S HARVARD AVE 6735 S STEWART AVE 7404 S PARNELL AVE 6917 S ELIZABETH ST 7406 S CHAMPLAIN AVE 6831 S HALSTED S T 7145 S EGGLESTON AVE | Owned by City | RS-3 RS-3 RS-3 RS-3 RT-4 RT-4 RS-3 RS-3 RS-3 B1-2 RT-4 | 6 WEST ENGLEWOOD 6 WEST ENGLEWOOD 6 ENGLEWOOD 6 WEST ENGLEWOOD 6 ENGLEWOOD 6 ENGLEWOOD 6 ENGLEWOOD 6 ENGLEWOOD 6 ENGLEWOOD 6 WEST ENGLEWOOD 6 WEST ENGLEWOOD 6 GEATER GRAND CROSSING 6 ENGLEWOOD 6 ENGLEWOOD 6 ENGLEWOOD 6 ENGLEWOOD 6 ENGLEWOOD | Partially Verified Unverified Unverified Unverified Unverified Unverified Unverified Unverified Unverified Unverified Partially Verified Unverified Unverified Unverified Unverified Unverified Unverified Unverified Unverified | |
| 20-20-331-006-0000 20-20-417-005-0000 20-20-419-040-0000 20-21-323-027-0000 20-20-417-021-0000 20-21-411-035-0000 20-21-400-041-0000 20-28-122-003-0000 20-20-323-005-0000 20-27-228-020-0000 20-21-306-009-0000 | 6915 S MAY ST 6942 S LOOMIS BLVD 7012 S LOWE AVE 6955 S MAY ST 6948 S HARVARD AVE 6735 S STEWART AVE 7404 S PARNELL AVE 6917 S ELIZABETH ST 7406 S CHAMPLAIN AVE 6831 S HALSTED ST | Owned by City | RS-3 RS-3 RS-3 RS-3 RS-3 RT-4 RT-4 RS-3 RS-3 RS-3 B1-2 | 6 WEST ENGLEWOOD 6 WEST ENGLEWOOD 6 ENGLEWOOD 6 WEST ENGLEWOOD 6 GEGEWOOD 6 WEST ENGLEWOOD 6 GREATER GRAND CROSSING 6 ENGLEWOOD | Partially Verified Unverified Unverified Unverified Unverified Unverified Unverified Unverified Unverified Unverified Partially Verified Partially Verified Unverified Unverified | |
| 20-20-331-006-0000 20-20-417-005-0000 20-20-319-040-0000 20-21-323-027-0000 20-20-417-021-0000 20-21-410-35-0000 20-21-400-041-0000 20-28-122-003-0000 20-27-228-020-0000 20-21-306-009-0000 20-21-306-009-0000 20-21-408-038-0000 | 6915 S MAY ST 6942 S LOOMIS BLVD 7012 S LOWE AVE 6955 S MAY ST 6948 S HARVARD AVE 6735 S STEWART AVE 7404 S PARNELL AVE 69317 S ELIZABETH ST 7406 S CHAMPLAIN AVE 6831 S HALSTEO ST 1435 S EGGLESTON AVE 6852 S LAFAYETTE AVE | Owned by City | RS-3 RS-3 RS-3 RS-3 RS-3 RT-4 RT-4 RS-3 RS-3 RS-3 RS-3 RS-3 RS-3 RS-3 RS-3 | 6 WEST ENGLEWOOD 6 WEST ENGLEWOOD 6 GEATER GRAND CROSSING 6 ENGLEWOOD 6 GREATER GRAND CROSSING 6 ENGLEWOOD 6 GREATER GRAND CROSSING 6 ENGLEWOOD 6 GREATER GRAND CROSSING | Partially Verified Unverified Partially Verified Unverified Unverified Unverified Partially Verified Partially Verified Partially Verified | |
| 20-20-331-006-0000 20-20-417-005-0000 20-20-417-005-0000 20-21-323-027-0000 20-20-417-021-0000 20-21-411-035-0000 20-21-410-035-0000 20-28-122-003-0000 20-20-323-005-0000 20-27-228-020-0000 20-21-306-009-0000 20-28-107-017-0000 20-21-305-0000 20-21-325-006-0000 | 6915 S MAY ST 6942 S LOOMIS BLVD 7012 S LOWE AVE 6955 S MAY ST 6948 S HARVARD AVE 6735 S STEWART AVE 7404 S PARNELL AVE 6917 S ELIZABETH ST 7406 S CHAMPLAIN AVE 6831 S HALSTED ST 7145 S EGGLESTON AVE 6825 S LAFAVETE AVE 7018 S PARNELL AVE | Owned by City | RS-3 RS-3 RS-3 RS-3 RT-4 RT-4 RS-3 RS-3 RS-3 B1-2 RT-4 | 6 WEST ENGLEWOOD 6 WEST ENGLEWOOD 6 ENGLEWOOD 6 WEST ENGLEWOOD 6 WEST ENGLEWOOD 6 GREATER GRAND CROSSING 6 ENGLEWOOD 6 GREATER GRAND CROSSING 6 GREATER GRAND CROSSING 6 GREATER GRAND CROSSING 6 ENGLEWOOD | Partially Verified Unverified Unverified Unverified Unverified Unverified Unverified Unverified Unverified Partially Verified Partially Verified Unverified | |
| 20-20-331-006-0000 20-20-417-006-0000 20-20-319-040-0000 20-21-323-027-0000 20-20-417-021-0000 20-21-411-035-0000 20-21-410-035-0000 20-28-122-003-0000 20-27-228-020-0000 20-27-228-020-0000 20-21-306-009-0000 20-21-306-009-0000 20-21-315-032-0000 20-21-325-006-0000 20-21-325-006-0000 | 6915 S MAY ST 6942 S LOOMIS BLVD 7012 S LOWE AVE 6955 S MAY ST 6948 S HARWARD AVE 6735 S STEWART AVE 7404 S PARNELL AVE 6917 S ELIZABETH ST 7406 S CHAMPLAIN AVE 6831 S HALSTED ST 7145 S EGGLESTON AVE 6852 S LAFAYETTE AVE 7018 S PARNELL AVE 6950 S WALLACE ST | Owned by City | RS-3 RS-3 RS-3 RS-3 RT-4 RT-4 RS-3 RS-3 RS-3 B1-2 RT-4 RS-3 RT-4 RS-3 | 6 WEST ENGLEWOOD 6 WEST ENGLEWOOD 6 WEST ENGLEWOOD 6 GEATER GRAND CROSSING 6 ENGLEWOOD | Partially Verified Unverified Unverified Unverified Unverified Unverified Unverified Unverified Unverified Partially Verified Partially Verified Unverified | |
| 20-20-331-006-0000 20-20-417-005-0000 20-20-319-040-0000 20-21-323-027-0000 20-20-417-021-0000 20-21-410-355-000 20-21-400-041-0000 20-28-122-003-0000 20-21-306-009-0000 20-21-306-009-0000 20-21-308-007-017-0000 20-21-325-006-0000 20-21-325-006-0000 20-21-325-006-0000 20-21-325-006-0000 20-21-31-0000000 20-21-31-0000000000000000000000000000000 | 6915 S MAY ST 6942 S LOOMIS BLVD 7012 S LOWE AVE 6955 S MAY ST 6948 S HARVARD AVE 6735 S STEWART AVE 7404 S PARNELL AVE 6917 S ELIZABETH ST 7406 S CHAMPLAIN AVE 6831 S HALSTED ST 7445 S EGGLESTON AVE 6832 S LAFAYETTE AVE 7018 S PARNELL AVE 6950 S WALLACE ST 1005 W 697H ST | Owned by City | RS-3 RS-3 RS-3 RS-3 RS-3 RT-4 RT-4 RS-3 RS-3 RS-3 RS-3 RT-4 RS-3 RT-4 RS-3 RS-3 RS-3 | 6 WEST ENGLEWOOD 6 WEST ENGLEWOOD 6 WEST ENGLEWOOD 6 GEATER GRAND CROSSING 6 ENGLEWOOD 6 GREATER GRAND CROSSING 6 ENGLEWOOD 6 ENGLEWOOD 6 ENGLEWOOD 6 ENGLEWOOD | Partially Verified Unverified Partially Verified Partially Verified Unverified Unverified Unverified Unverified Unverified Unverified Unverified Partially Verified Unverified Unverified Partially Verified Partially Verified | |
| 20-20-331-006-0000 20-20-417-005-0000 20-20-319-040-0000 20-21-323-027-0000 20-20-417-021-0000 20-21-410-031-0000 20-21-400-041-0000 20-28-122-003-0000 20-21-306-009-0000 20-21-306-009-0000 20-21-306-009-0000 20-21-325-006-0000 20-21-316-032-0000 20-21-325-006-0000 20-21-316-032-0000 20-21-316-032-0000 20-21-324-038-0000 20-21-324-038-0000 20-21-324-038-0000 | 6915 S MAY ST 6942 S LOOMIS BLVD 7012 S LOWE AVE 6955 S MAY ST 6948 S HARVARD AVE 6735 S STEWART AVE 7404 S PARNELL AVE 6917 S ELIZABETH ST 7406 S CHAMPLAIN AVE 6831 S HALSTED ST 7145 S EGGLESTON AVE 6852 S LAFAVETTE AVE 7018 S PARNELL AVE 6950 S WALLACE ST 7008 S WALLACE ST | Owned by City | RS-3 RS-3 RS-3 RS-3 RT-4 RT-4 RS-3 RS-3 B1-2 RT-4 RS-3 RT-4 RS-3 RT-4 RS-3 RS-3 RS-3 RS-3 | 6 WEST ENGLEWOOD 6 WEST ENGLEWOOD 6 WEST ENGLEWOOD 6 GREATER GRAND CROSSING 6 ENGLEWOOD 6 GREATER GRAND CROSSING 6 ENGLEWOOD 6 ENGLEWOOD 6 GREATER GRAND CROSSING 6 ENGLEWOOD | Partially Verified Unverified Unverified Unverified Unverified Unverified Unverified Unverified Unverified Unverified Partially Verified Partially Verified Unverified | |
| 20-20-331-006-0000 20-20-417-006-0000 20-20-319-040-0000 20-21-323-027-0000 20-20-417-021-0000 20-21-411-035-0000 20-21-410-035-0000 20-28-122-003-0000 20-27-228-020-0000 20-27-228-020-0000 20-21-306-009-0000 20-21-306-009-0000 20-21-318-038-0000 20-21-318-032-0000 20-21-318-0338-0000 20-21-314-0338-0000 20-21-314-034-0000 20-21-314-014-0000 20-21-314-014-0000 | 6915 S MAY ST 6942 S LOOMIS BLVD 7012 S LOWE AVE 6955 S MAY ST 6948 S HARWARD AVE 6735 S STEWART AVE 7404 S PARNELL AVE 6917 S ELIZABETH ST 7406 S CHAMPLAIN AVE 6831 S HALSTED ST 7145 S EGGLESTON AVE 6852 S LAFAYETTE AVE 7018 S PARNELL AVE 6950 S WALLACE ST 1005 W 69TH ST 7008 S WALLACE ST 6939 S EMERALD AVE | Owned by City | RS-3 RS-3 RS-3 RS-3 RS-3 RT-4 RT-4 RS-3 RS-3 B1-2 RT-4 RS-3 RT-4 RS-3 RS-3 RS-3 RS-3 RS-3 RS-3 RS-3 RS-3 | 6 WEST ENGLEWOOD 6 WEST ENGLEWOOD 6 WEST ENGLEWOOD 6 GEATER GRAND CROSSING 6 ENGLEWOOD | Partially Verified Unverified Unverified Unverified Unverified Unverified Unverified Unverified Unverified Unverified Partially Verified Partially Verified Unverified | |
| 20-20-331-006-0000 20-20-417-005-0000 20-20-319-040-0000 20-21-323-027-0000 20-20-417-021-0000 20-21-410-35-0000 20-21-400-041-0000 20-28-122-003-0000 20-21-306-009-0000 20-21-306-009-0000 20-21-325-005-0000 20-21-325-005-0000 20-21-325-005-0000 20-21-325-005-0000 20-21-325-005-0000 20-21-324-038-0000 20-21-324-038-0000 20-21-324-038-0000 20-21-324-038-0000 20-21-324-038-0000 20-21-324-038-0000 20-21-324-038-0000 20-21-324-038-0000 20-21-324-038-0000 20-21-324-038-0000 20-21-324-038-0000 20-21-324-038-0000 | 6915 S MAY ST 6942 S LOOMIS BLVD 7012 S LOWE AVE 6955 S MAY ST 6948 S HARVARD AVE 6735 S STEWART AVE 7404 S PARNELL AVE 6917 S ELIZABETH ST 7406 S CHAMPLAIN AVE 6831 S HALSTED ST 7445 S EGGLESTON AVE 6832 S LAFAYETTE AVE 7018 S PARNELL AVE 6950 S WALLACE ST 1005 W 6971 ST 7008 S WALLACE ST 6939 S EMERALD AVE 327 W 701H PL | Owned by City | RS-3 RS-3 RS-3 RS-3 RS-3 RS-3 RT-4 RS-3 RS-3 RS-3 RT-4 RS-3 RT-4 RS-3 RT-4 RS-3 RS-3 RS-3 RS-3 RS-3 RS-3 RS-3 RS-3 | 6 WEST ENGLEWOOD 6 WEST ENGLEWOOD 6 ENGLEWOOD 6 WEST ENGLEWOOD 6 GENGLEWOOD 6 GENGLEWOOD 6 GEATE RGAND CROSSING 6 ENGLEWOOD 6 ENGLEWOOD 6 GREATE GRAND CROSSING 6 ENGLEWOOD | Partially Verified Unverified Partially Verified Partially Verified Partially Verified Partially Verified | |
| 20-20-331-006-0000 20-20-417-006-0000 20-20-319-040-0000 20-21-323-027-0000 20-21-411-035-0000 20-21-410-035-0000 20-21-400-041-0000 20-23-3005-0000 20-27-228-020-0000 20-27-228-020-0000 20-21-306-009-0000 20-21-316-032-0000 20-21-316-032-0000 20-21-314-038-0000 20-21-314-038-0000 20-21-314-038-0000 20-21-314-038-0000 20-21-314-038-0000 20-21-314-014-0000 20-21-314-014-0000 20-21-314-014-0000 20-29-213-007-0000 | 6915 S MAY ST 6942 S LOOMIS BLVD 7012 S LOWE AVE 6955 S MAY ST 6948 S HARVARD AVE 6735 S STEWART AVE 7404 S PARNELL AVE 6917 S ELIZABETH ST 7406 S CHAMPLAIN AVE 6831 S HALSTED ST 7145 S EGGLESTON AVE 6852 S LAFAVETTE AVE 7018 S PARNELL AVE 6950 S WALLACE ST 1005 W 69TH ST 7008 S WALLACE ST 6939 S EMERALD AVE 327 W 70TH PL 7215 S SANGAMON ST | Owned by City | RS-3 RS-3 RS-3 RS-3 RS-3 RS-3 RS-3 RS-3 | 6 WEST ENGLEWOOD 6 WEST ENGLEWOOD 6 GEATER GRAND CROSSING 6 ENGLEWOOD 6 GREATER GRAND CROSSING 6 ENGLEWOOD 6 GREATER GRAND CROSSING 6 GREATER GRAND CROSSING 6 GREATER GRAND CROSSING 6 GREATER GRAND CROSSING 6 ENGLEWOOD | Partially Verified Unverified Unverified Unverified Unverified Unverified Unverified Unverified Unverified Unverified Partially Verified Partially Verified Unverified Partially Verified Unverified Unverified Unverified Unverified | |
| 20-20-331-006-0000 20-20-417-006-0000 20-20-319-040-0000 20-21-323-027-0000 20-20-417-021-0000 20-21-411-035-0000 20-21-410-035-0000 20-28-122-003-0000 20-28-32-005-0000 20-27-228-020-0000 20-21-306-009-0000 20-21-306-009-0000 20-21-316-032-0000 20-21-316-032-0000 20-21-316-032-0000 20-21-314-014-0000 20-21-314-014-0000 20-21-423-011-0000 20-21-423-011-0000 20-20-323-007-0000 20-20-323-007-0000 | 6915 S MAY ST 6942 S LOOMIS BLVD 7012 S LOWE AVE 6955 S MAY ST 6948 S HARVARD AVE 6735 S STEWART AVE 7404 S PARNELL AVE 6917 S ELIZABETH ST 7406 S CHAMPLAIN AVE 6831 S HALSTED ST 7145 S EGGLESTON AVE 6852 S LAFAYETTE AVE 7018 S PARNELL AVE 6950 S WALLACE ST 1005 W 697TH ST 7008 S WALLACE ST 6939 S EMERALD AVE 327 W 70TH PL 7215 S SANGAMON ST 1223 W 697TH ST | Owned by City | RS-3 RS-3 RS-3 RS-3 RS-3 RS-3 RS-3 RS-3 | 6 WEST ENGLEWOOD 6 WEST ENGLEWOOD 6 WEST ENGLEWOOD 6 GEATER GRAND CROSSING 6 ENGLEWOOD | Partially Verified Unverified Partially Verified Unverified | |
| 20-20-331-006-0000 20-20-417-005-0000 20-20-319-040-0000 20-21-323-027-0000 20-20-417-021-0000 20-21-410-35-0000 20-21-400-041-0000 20-28-122-003-0000 20-21-306-009-0000 20-21-306-009-0000 20-21-325-005-0000 20-21-325-005-0000 20-21-325-005-0000 20-21-325-005-0000 20-21-324-010-0000 20-21-324-010-0000 20-21-324-038-0000 20-21-324-038-0000 20-21-324-038-0000 20-21-324-038-0000 20-21-324-038-0000 20-21-324-038-0000 20-21-325-001-0000 20-21-32007-0000 20-22-213-007-0000 20-28-200-019-0000 | 6915 S MAY ST 6942 S LOOMIS BLVD 7012 S LOWE AVE 6955 S MAY ST 6948 S HARVARD AVE 6735 S STEWART AVE 7404 S PARNELL AVE 6917 S ELIZABETH ST 7406 S CHAMPLAIN AVE 6831 S HALSTED ST 7145 S EGGLESTON AVE 6832 S LAFAYETTE AVE 7018 S PARNELL AVE 6950 S WALLACE ST 1005 W 69TH ST 7008 S WALLACE ST 1007 W 70TH PL 7215 S SANGAMON ST 1223 W 69TH ST 7158 S HARVARD AVE | Owned by City | RS-3 RS-3 RS-3 RS-3 RS-3 RS-3 RT-4 RS-3 RS-3 RT-4 RS-3 RT-4 RS-3 RS-3 RS-3 RS-3 RS-3 RS-3 RS-3 RS-3 | 6 WEST ENGLEWOOD 6 WEST ENGLEWOOD 6 GEATE RGAND CROSSING 6 ENGLEWOOD 6 ERGEATE RGAND CROSSING 6 ENGLEWOOD 6 GREATER GRAND CROSSING 6 ENGLEWOOD 6 ENGLEWOOD 6 OREATER GRAND CROSSING 6 WEST ENGLEWOOD 6 WEST ENGLEWOOD 6 OWEST ENGLEWOOD 6 OWEST ENGLEWOOD 6 OWEST ENGLEWOOD 6 OWEST ENGLEWOOD | Partially Verified Unverified Partially Verified Unverified | |
| 20-20-331-006-0000 20-20-417-006-0000 20-21-323-027-0000 20-21-323-027-0000 20-21-410-035-0000 20-21-410-035-0000 20-21-400-041-0000 20-23-3005-0000 20-27-228-020-0000 20-27-228-020-0000 20-21-306-009-0000 20-21-316-032-0000 20-21-316-032-0000 20-21-314-038-0000 20-21-314-014-0000 20-21-314-014-0000 20-21-314-014-0000 20-21-314-014-0000 20-21-314-014-0000 20-21-31-007-0000 20-20-323-001-0000 20-28-20-019-0000 20-28-20-019-0000 20-21-30-019-0000 20-21-30-019-0000 20-21-30-019-0000 20-21-30-019-0000 20-21-30-019-0000 20-21-30-019-0000 20-21-30-019-0000 20-21-30-019-0000 | 6915 S MAY ST 6942 S LOOMIS BLVD 7012 S LOWE AVE 6955 S MAY ST 6948 S HARVARD AVE 6735 S STEWART AVE 7404 S PARNELL AVE 6917 S ELIZABETH ST 7406 S CHAMPLAIN AVE 6831 S HALSTED ST 7145 S EGGLESTON AVE 6832 S LAFAVETTE AVE 7018 S PARNELL AVE 6950 S WALLACE ST 1005 W 69TH ST 7008 S WALLACE ST 6939 S EMERALD AVE 327 W 70TH PL 7215 S SANGAMON ST 1223 W 69TH ST 7158 S HARVARD AVE 6824 S PARNELL AVE | Owned by City | RS-3 RS-3 RS-3 RS-3 RS-3 RS-3 RS-3 RS-3 | 6 WEST ENGLEWOOD 6 WEST ENGLEWOOD 6 WEST ENGLEWOOD 6 GRATER GRAND CROSSING 6 ENGLEWOOD 6 GREATER GRAND CROSSING 6 ENGLEWOOD 6 GREATER GRAND CROSSING | Partially Verified Unverified Partially Verified Unverified Partially Verified Unverified | |
| 20-20-331-006-0000 20-20-417-006-0000 20-20-319-040-0000 20-21-323-027-0000 20-21-411-035-0000 20-21-411-035-0000 20-21-410-031-0000 20-28-122-003-0000 20-27-228-020-0000 20-27-228-020-0000 20-21-306-009-0000 20-21-306-009-0000 20-21-316-032-0000 20-21-325-006-0000 20-21-316-032-0000 20-21-314-014-0000 20-21-324-038-0000 20-21-324-038-0000 20-21-324-038-0000 20-21-323-001-0000 20-22-33-001-0000 20-28-200-019-0000 20-28-200-019-0000 20-28-200-019-0000 20-29-215-042-0000 | 6915 S MAY ST 6942 S LOOMIS BLVD 7012 S LOWE AVE 6955 S MAY ST 6948 S HARVARD AVE 6735 S STEWART AVE 7404 S PARNELL AVE 6917 S ELIZABETH ST 7406 S CHAMPLAIN AVE 6831 S HALISTED ST 7145 S EGGIESTON AVE 6832 S LAFAYETTE AVE 7018 S PARNELL AVE 6950 S WALLACE ST 1005 W 69TH ST 7008 S WALLACE ST 6939 S EMERALD AVE 327 W 70TH PL 7215 S SANGAMON ST 1223 W 69TH ST 7158 S HARVARD AVE 6824 S PARNELL AVE 7250 S HALISTED ST | Owned by City | RS-3 RS-3 RS-3 RS-3 RS-3 RS-3 RS-3 RS-3 | 6 WEST ENGLEWOOD 6 WEST ENGLEWOOD 6 WEST ENGLEWOOD 6 GENGLEWOOD 6 GENGLEWOOD 6 GENGLEWOOD 6 ENGLEWOOD 6 GENGLEWOOD 6 GENGLEWOOD 6 OF ENGLEWOOD 6 ENGLEWOOD 6 ENGLEWOOD 6 OF ENGLEWOOD 6 ENGLEWOOD 6 ENGLEWOOD 6 GENGLEWOOD 6 GENGLEWOOD 6 ENGLEWOOD 6 ENGLEWOOD 6 ENGLEWOOD | Partially Verified Unverified | |
| 20-20-331-006-0000 20-20-417-005-0000 20-20-319-040-0000 20-21-323-027-0000 20-20-417-021-0000 20-21-410-35-0000 20-21-400-041-0000 20-28-122-003-0000 20-21-306-009-0000 20-21-306-009-0000 20-21-325-005-0000 20-21-325-005-0000 20-21-325-005-0000 20-21-325-005-0000 20-21-325-005-0000 20-21-325-005-0000 20-21-325-005-0000 20-21-324-010-0000 20-21-324-010-0000 20-21-324-010-0000 20-21-325-005-0000 20-21-309-010-0000 20-21-309-010-0000 20-21-309-010-0000 20-21-309-010-0000 20-22-115-042-0000 20-22-115-042-0000 20-22-115-042-0000 | 6915 S MAY ST 6942 S LOOMIS BLVD 7012 S LOWE AVE 6955 S MAY ST 6948 S HARVARD AVE 6735 S STEWART AVE 7404 S PARNELL AVE 6917 S ELIZABETH ST 7406 S CHAMPLAIN AVE 6831 S HALSTED ST 7145 S EGGLESTON AVE 6832 S LAFAYETTE AVE 7018 S PARNELL AVE 6950 S WALLACE ST 1005 W 697H ST 7008 S WALLACE ST 1005 W 697H ST 7008 S WALLACE ST 1023 W 907H ST 7158 S HARVARD AVE 6824 S PARNELL AVE 6824 S PARNELL AVE 7518 S HARVARD AVE 6824 S PARNELL AVE 7525 S HARVARD AVE 6824 S PARNELL AVE 7525 S HALSTED ST 7129 S EGGLESTON AVE | Owned by City | RS-3 RS-3 RS-3 RS-3 RS-3 RS-3 RS-3 RS-3 | 6 WEST ENGLEWOOD 6 WEST ENGLEWOOD 6 GREATE GRAND CROSSING 6 ENGLEWOOD 6 GREATE GRAND CROSSING 6 ENGLEWOOD 6 GREATER GRAND CROSSING 6 ENGLEWOOD 6 ENGLEWOOD 6 ENGLEWOOD 6 ENGLEWOOD 6 ENGLEWOOD | Partially Verified Unverified | |
| 20-20-331-006-0000 20-20-417-006-0000 20-20-319-040-0000 20-21-323-027-0000 20-20-417-021-0000 20-21-410-035-0000 20-21-410-035-0000 20-21-400-041-0000 20-23-3005-0000 20-27-228-020-0000 20-21-336-009-0000 20-21-408-038-0000 20-21-408-038-0000 20-21-316-032-0000 20-21-314-010-0000 20-21-314-010-0000 20-21-314-010-0000 20-21-314-010-0000 20-21-310-010-0000 20-21-310-010-0000 20-21-310-010-0000 20-21-310-010-0000 20-21-310-010-0000 20-21-310-010-0000 20-21-310-010-0000 20-21-310-010-0000 20-21-310-010-0000 20-21-310-010-0000 20-21-310-010-0000 20-21-310-010-0000 20-28-210-010-0000 20-28-107-009-0000 20-28-107-009-0000 20-28-110-012-0000 | 6915 S MAY ST 6942 S LOOMIS BLVD 7012 S LOWE AVE 6955 S MAY ST 6948 S HARVARD AVE 6735 S STEWART AVE 7404 S PARNELL AVE 6917 S ELIZABETH ST 7406 S CHAMPLAIN AVE 6831 S HALSTED ST 7145 S EGGLESTON AVE 6832 S LARAVETTE AVE 7018 S PARNELL AVE 6950 S WALLACE ST 1005 W 697H ST 7008 S WALLACE ST 6939 S EMERALD AVE 327 W 707H PL 7215 S SANGAMON ST 1223 W 697H ST 7258 S HARVARD AVE 6824 S PARNELL AVE 7250 S HALSTED ST 729 S 6GGLESTON AVE 6824 S PARNELL AVE 7250 S HALSTED ST 729 S 6GGLESTON AVE | Owned by City | RS-3 RS-3 RS-3 RS-3 RS-3 RS-3 RS-3 RS-3 | 6 WEST ENGLEWOOD 6 WEST ENGLEWOOD 6 GEATER GRAND CROSSING 6 ENGLEWOOD 6 GREATER GRAND CROSSING 6 ENGLEWOOD 6 GREATER GRAND CROSSING 6 ENGLEWOOD 6 ENGLEWOOD 6 GREATER GRAND CROSSING 6 GREATER GRAND CROSSING 6 GREATER GRAND CROSSING 6 ENGLEWOOD 6 WEST ENGLEWOOD 6 GREATER GRAND CROSSING 6 ENGLEWOOD | Partially Verified Unverified Partially Verified Unverified | |
| 20-20-331-006-0000 20-20-417-006-0000 20-20-319-040-0000 20-21-323-027-0000 20-21-411-035-0000 20-21-411-035-0000 20-21-410-031-0000 20-21-400-041-0000 20-28-122-003-0000 20-27-228-020-0000 20-27-228-020-0000 20-21-306-009-0000 20-21-306-009-0000 20-21-306-009-0000 20-21-316-032-0000 20-21-325-006-0000 20-21-325-001-0000 20-21-324-038-0000 20-21-324-038-0000 20-21-324-038-0000 20-21-324-038-0000 20-21-324-038-0000 20-21-325-001-0000 20-28-210-10000 20-28-210-10000 20-28-110-012-0000 20-28-110-012-0000 20-28-110-012-0000 20-28-110-012-0000 20-28-110-012-0000 20-28-110-012-0000 20-28-112-011-0000 | 6915 S MAY ST 6942 S LOOMIS BLVD 7012 S LOWE AVE 6955 S MAY ST 6948 S HARVARD AVE 6955 S MAY ST 6948 S HARVARD AVE 6913 S ELIZABETH ST 7404 S PARNELL AVE 6931 S ELIZABETH ST 7406 S CHAMPLAIN AVE 6831 S HALSTED ST 7455 E 6GGLESTON AVE 6832 S LAFAYETTE AVE 7018 S PARNELL AVE 6950 S WALLACE ST 1005 W 69TH ST 7008 S WALLACE ST 6939 S EMERALD AVE 327 W 70TH PL 7215 S SANGAMON ST 1223 W 69TH ST 7158 S HARVARD AVE 6824 S PARNELL AVE 7250 S HALSTED ST 7129 S EGGLESTON AVE 7244 S PARNELL AVE 7244 S PARNELL AVE | Owned by City | RS-3 RS-3 RS-3 RS-3 RS-3 RS-3 RS-3 RS-3 | 6 WEST ENGLEWOOD 6 WEST ENGLEWOOD 6 WEST ENGLEWOOD 6 GENGLEWOOD 6 GENGLEWOOD 6 GENGLEWOOD 6 ENGLEWOOD | Partially Verified Unverified | |
| 20-20-331-006-0000 20-20-417-005-0000 20-20-319-040-0000 20-21-323-027-0000 20-20-417-021-0000 20-21-410-35-0000 20-21-400-041-0000 20-28-122-003-0000 20-21-306-009-0000 20-21-306-009-0000 20-21-306-009-0000 20-21-325-005-0000 20-21-326-009-0000 20-21-326-009-0000 20-21-326-009-0000 20-21-326-009-0000 20-21-326-009-0000 20-21-326-009-0000 20-21-326-009-0000 20-21-326-009-0000 20-21-326-009-0000 20-21-326-009-0000 20-21-309-010-0000 20-28-200-019-0000 20-28-10-010-0000 20-28-110-012-0000 20-28-110-012-0000 20-28-110-012-0000 20-28-110-012-0000 20-28-110-012-0000 20-28-110-012-0000 20-38-110-012-0000 20-38-110-012-0000 20-38-110-013-0000 | 6915 S MAY ST 6942 S LOOMIS BLVD 7012 S LOWE AVE 6955 S MAY ST 6948 S HARVARD AVE 6735 S STEWART AVE 7404 S PARNELL AVE 6917 S ELIZABETH ST 7406 S CHAMPLAIN AVE 6831 S HALSTED ST 7145 S EGGLESTON AVE 6832 S LAFAYETTE AVE 7018 S PARNELL AVE 6950 S WALLACE ST 1005 W 6971 ST 7008 S WALLACE ST 6939 S EMERALD AVE 327 W 70TH PL 7215 S SANGAMON ST 1223 W 6971 ST 7158 S HARVARD AVE 6824 S PARNELL AVE 7225 S HALSTED ST 7129 S EGGLESTON AVE 7235 S UNION AVE 7235 S UNION AVE 7234 S PARNELL AVE 7235 S S UNION AVE 7244 S PARRELL AVE 7235 S S UNION AVE 7244 S PARRELL AVE | Owned by City | RS-3 RS-3 RS-3 RS-3 RS-3 RS-3 RS-3 RS-3 | 6 WEST ENGLEWOOD 6 WEST ENGLEWOOD 6 GREATE GRAND CROSSING 6 ENGLEWOOD 6 GREATER GRAND CROSSING 6 ENGLEWOOD | Partially Verified Unverified | |
| 20-20-331-006-0000 20-20-417-006-0000 20-20-319-040-0000 20-21-323-027-0000 20-20-417-021-0000 20-21-410-035-0000 20-21-410-035-0000 20-21-400-041-0000 20-23-3005-0000 20-27-228-020-0000 20-21-306-009-0000 20-21-306-009-0000 20-21-408-038-0000 20-21-316-032-0000 20-21-314-010-0000 20-21-314-010-0000 20-21-314-010-0000 20-21-314-010-0000 20-21-314-010-0000 20-21-314-010-0000 20-21-314-010-0000 20-21-314-010-0000 20-28-200-019-0000 20-28-200-019-0000 20-28-215-042-0000 20-28-112-013-0000 20-28-112-013-0000 20-28-112-013-0000 20-28-112-013-0000 20-28-112-013-0000 20-28-110-012-0000 20-28-110-012-0000 20-28-110-012-0000 20-28-110-012-0000 20-28-110-012-0000 20-28-110-012-0000 20-28-110-012-0000 20-28-110-012-0000 20-28-110-012-0000 20-28-110-012-0000 20-28-110-012-0000 20-28-110-012-0000 20-28-110-012-0000 20-28-110-012-0000 20-28-110-012-0000 20-28-110-012-0000 20-28-110-012-0000 | 6915 S MAY ST 6942 S LOOMIS BLVD 7012 S LOWE AVE 6955 S MAY ST 6948 S HARVARD AVE 6735 S STEWART AVE 7404 S PARNELL AVE 6917 S ELIZABETH ST 7406 S CHAMPLAIN AVE 6831 S HALSTED ST 7145 S EGGLESTON AVE 6832 S LARAVETTE AVE 7018 S PARNELL AVE 6950 S WALLACE ST 1005 W 69TH ST 7008 S WALLACE ST 6939 S EMERALD AVE 327 W 70TH PL 7215 S SANGAMON ST 1223 W 69TH ST 7128 S HARVARD AVE 6824 S PARNELL AVE 7250 S HALSTED ST 729 S 6GLESTON AVE 6824 S PARNELL AVE 7250 S HALSTED ST 7293 S STATE ST 7206 S HALSTED ST 7206 S HALSTED ST 7206 S HALSTED ST | Owned by City | RS-3 RS-3 RS-3 RS-3 RS-3 RS-3 RS-3 RS-3 | 6 WEST ENGLEWOOD 6 WEST ENGLEWOOD 6 GEATER GRAND CROSSING 6 ENGLEWOOD 6 GREATER GRAND CROSSING 6 ENGLEWOOD 6 GREATER GRAND CROSSING 6 ENGLEWOOD 6 ENGLEWOOD 6 GREATER GRAND CROSSING 6 ENGLEWOOD 6 CHATHAM 6 ENGLEWOOD | Partially Verified Unverified Partially Verified Unverified | |
| 20-20-331-006-0000 20-20-417-005-0000 20-20-319-040-0000 20-21-323-027-0000 20-21-411-035-0000 20-21-411-035-0000 20-21-410-031-0000 20-21-400-041-0000 20-28-122-003-0000 20-27-228-020-0000 20-27-228-020-0000 20-21-306-009-0000 20-21-306-009-0000 20-21-306-009-0000 20-21-316-032-0000 20-21-325-005-0000 20-21-316-032-0000 20-21-314-014-0000 20-21-324-038-0000 20-21-324-038-0000 20-21-324-011-0000 20-21-325-001-0000 20-28-107-009-0000 20-28-107-009-0000 20-28-107-009-0000 20-28-110-012-0000 20-28-110-012-0000 20-28-110-012-0000 20-28-110-012-0000 20-28-110-012-0000 20-28-110-012-0000 20-28-122-013-0000 20-28-122-013-0000 20-29-215-042-0000 20-29-215-042-0000 20-29-215-042-0000 20-29-215-042-0000 20-29-215-042-0000 20-29-215-042-0000 20-29-215-042-0000 20-29-215-042-0000 20-29-215-042-0000 20-29-215-042-0000 | 6915 S MAY ST 6942 S LOOMIS BLVD 7012 S LOOWE AVE 6955 S MAY ST 6948 S HARVARD AVE 6955 S MAY ST 6948 S HARVARD AVE 6935 S STEWART AVE 7404 S PARNELL AVE 6931 S ELIZABETH ST 7406 S CHAMPLAIN AVE 6831 S HALSTED ST 7455 E 6GLESTON AVE 6831 S HALSTED ST 705 S WALLACE ST 1005 W 69TH ST 7008 S WALLACE ST 6939 S EMERALD AVE 327 W 70TH PL 7215 S SANGAMON ST 1223 W 69TH ST 7158 S HARVARD AVE 6824 S PARNELL AVE 7235 S HALSTED ST 7129 S EGGLESTON AVE 7235 S UNION AVE 7244 S PARNELL AVE 7235 S STATE ST 7206 S HALSTED ST 71027 S CARPENTER ST | Owned by City | RS-3 RS-3 RS-3 RS-3 RS-3 RS-3 RS-3 RS-3 | 6 WEST ENGLEWOOD 6 WEST ENGLEWOOD 6 GEATER GRAND CROSSING 6 ENGLEWOOD 6 GREATER GRAND CROSSING 6 ENGLEWOOD 6 GREATER GRAND CROSSING 6 ENGLEWOOD 6 GREATER GRAND CROSSING 6 ENGLEWOOD 6 ENGLEWOOD 6 ENGLEWOOD 6 ENGLEWOOD 6 GREATER GRAND CROSSING 6 ENGLEWOOD | Partially Verified Unverified | |
| 20-20-331-006-0000 20-20-417-006-0000 20-20-319-040-0000 20-21-323-027-0000 20-21-410-35-0000 20-21-410-35-0000 20-21-400-041-0000 20-23-3005-0000 20-27-228-020-0000 20-27-228-020-0000 20-21-336-009-0000 20-21-316-032-0000 20-21-316-032-0000 20-21-314-014-0000 20-21-314-014-0000 20-21-314-014-0000 20-21-314-014-0000 20-21-314-014-0000 20-21-314-014-0000 20-21-314-014-0000 20-21-309-010-0000 20-28-210-019-0000 20-28-210-019-0000 20-28-210-019-0000 20-28-210-019-0000 20-28-210-019-0000 20-28-210-019-0000 20-28-210-019-0000 20-28-210-019-0000 20-28-210-019-0000 20-28-210-019-0000 20-28-210-019-0000 20-28-210-019-0000 20-28-210-019-0000 20-28-210-019-0000 20-28-210-019-0000 20-28-210-019-0000 20-28-210-019-0000 20-28-210-019-0000 20-28-210-019-0000 20-28-210-019-0000 20-28-210-019-0000 20-28-210-019-0000 20-28-210-019-0000 | 6915 S MAY ST 6942 S LOOMIS BLVD 7012 S LOWE AVE 6955 S MAY ST 6948 S HARVARD AVE 6955 S MAY ST 6948 S HARVARD AVE 6937 S ELIZABETH ST 7404 S PARNELL AVE 6917 S ELIZABETH ST 7405 C HAMPUAIN AVE 6831 S HALSTED ST 7145 S EGGLESTON AVE 6832 S LAFAYETTE AVE 7018 S PARNELL AVE 6950 S WALLACE ST 1005 W 697H ST 7008 S WALLACE ST 6939 S EMERALD AVE 327 W 70TH PL 7215 S SANGAMON ST 1223 W 697H ST 7158 S HARVARD AVE 6824 S PARNELL AVE 7250 S HALSTED ST 7129 S EGGLESTON AVE 7235 S UNION AVE 7244 S PARNELL AVE 7235 S HALSTED ST 7206 S HALSTED ST 7206 S HALSTED ST 7206 S HALSTED ST 7207 S CARPENTER ST 7206 S HALSTED ST 7207 S CARPENTER ST 7208 S HARVARD AVE | Owned by City | RS-3 RS-3 RS-3 RS-3 RS-3 RS-3 RS-3 RS-3 | 6 WEST ENGLEWOOD 6 WEST ENGLEWOOD 6 GREATER GRAND CROSSING 6 ENGLEWOOD 6 GREATER GRAND CROSSING 6 ENGLEWOOD 6 GREATER GRAND CROSSING 6 ENGLEWOOD | Partially Verified Unverified Partially Verified Unverified | |

| 20-28-226-015-0000 | 7400 S WENTWORTH AVE | Owned by City - | RS-3 | 6 GREATER GRAND CROSSING | Partially Verified | - |
|------------------------------------------|----------------------------------------|---------------------------------|--------------|---------------------------------------------|--------------------------|--------------|
| 20-20-411-034-0000 | 6832 S MORGAN ST | Owned by City - | RS-3 | 6 ENGLEWOOD | Unverified | |
| 20-29-215-039-0000 | 7244 S HALSTED ST | Owned by City - | B1-2 | 6 ENGLEWOOD | Unverified | |
| 20-28-210-024-0000 21-31-224-023-0000 | 7236 S YALE AVE 8106 S BRANDON AVE | Owned by City - | RT-4 RS-3 | 6 GREATER GRAND CROSSING 7 SOUTH CHICAGO | Unverified Unverified | - |
| | | Owned by City - | RS-3 | | | - |
| 21-31-225-007-0000 20-25-104-002-0000 | 2807 E 82ND ST 7128 S RIDGELAND AVE | Owned by City - Owned by City - | RT-4 | 7 SOUTH CHICAGO 7 SOUTH SHORE | Unverified Unverified | |
| 20-25-129-010-0000 | 7347 S BENNETT AVE | Owned by City - | RS-3 | 7 SOUTH SHORE | Unverified | |
| 21-30-403-009-0000 | 2827 E 77TH PL | Owned by City - | RT-4 | 7 SOUTH SHORE | Unverified | |
| 21-31-407-015-0000 | 7935 S MANISTEE AVE | | RT-4 | 7 SOUTH CHICAGO | Verified | 4/15/2017 - |
| 21-30-306-005-0000 | 2715 E 75TH PL | Owned by City - Owned by City - | RT-4 | 7 SOUTH CHICAGO 7 SOUTH SHORE | Partially Verified | 4/13/2017 - |
| 21-30-304-031-0000 | 2605 E 75TH ST | Owned by City - | B3-2 | 7 SOUTH SHORE | Verified | 2/3/2016 - |
| 21-30-311-006-0000 | 7611 S COLFAX AVE | Owned by City - | RT-4 | 7 SOUTH SHORE | Verified | 3/22/2000 - |
| 26-06-102-034-0000 | 8777 S SOUTH CHICAGO AVE | Owned by City - | RS-3 | 7 SOUTH CHICAGO | Verified | 9/17/2002 - |
| 21-31-230-026-0000 | 8208 S HOUSTON AVE | Owned by City - | RS-3 | 7 SOUTH CHICAGO | Unverified | 5/17/2002 - |
| 21-30-117-017-0000 | 2474 E 75TH ST | Owned by City - | B3-2 | 7 SOUTH SHORE | Unverified | |
| 21-31-225-027-0000 | 8239 S BURNHAM AVE | Owned by City - | M1-2 | 7 SOUTH CHICAGO | Unverified | |
| 21-30-407-035-0000 | 2828 E 79TH ST | Owned by City - | B3-2 | 7 SOUTH SHORE | Unverified | |
| 21-30-418-010-0000 | 7870 S SOUTH SHORE DR | Owned by City - | B3-3 | 7 SOUTH CHICAGO | Unverified | |
| 21-30-115-016-0000 | 7414 S PHILLIPS AVE | Owned by City - | RT-4 | 7 SOUTH SHORE | Unverified | |
| 21-31-328-043-0000 | 2618 E 87TH ST | Owned by City - | B3-1 | 7 SOUTH CHICAGO | Unverified | |
| 20-25-218-001-0000 | 7301 S LUELLA AVE | Owned by City - | B1-1 | 7 SOUTH SHORE | Unverified | |
| 21-31-404-002-0000 | 3003 E 83RD ST | Owned by City - | B3-2 | 7 SOUTH CHICAGO | Unverified | |
| 21-32-102-022-0000 | 8256 S BUFFALO AVE | Owned by City - | RS-3 | 7 SOUTH CHICAGO | Unverified | |
| 20-25-404-022-0000 | 7520 S LUELLA AVE | Owned by City - | RS-2 | 7 SOUTH SHORE | Verified | 5/19/1994 - |
| 21-30-200-003-0000 | 2665 E 75TH ST | Owned by City - | PD 571 | 7 SOUTH SHORE | Unverified | 5,15,1554 |
| 21-30-303-009-0000 | 7512 S COLFAX AVE | Owned by City - | B3-2 | 7 SOUTH SHORE | Unverified | |
| 21-31-209-028-0000 | 8016 S ESCANABA AVE | Owned by City - | RS-3 | 7 SOUTH CHICAGO | Unverified | |
| 21-31-211-023-0000 | 3025 E 80TH ST | Owned by City - | RS-3 | 7 SOUTH CHICAGO | Unverified | |
| 21-31-321-043-0000 | 8521 S SAGINAW AVE | Owned by City - | RS-3 | 7 SOUTH CHICAGO | Unverified | |
| 20-25-102-001-0000 | 1701 E 71ST ST | Owned by City - | B3-2 | 7 SOUTH SHORE | Unverified | |
| 21-31-106-042-0000 | 2721 E 79TH ST | Owned by City - | B3-2 | 7 SOUTH CHICAGO | Unverified | |
| 21-30-110-013-0000 | 7345 S PHILLIPS AVE | Owned by City - | RT-4 | 7 SOUTH SHORE | Unverified | |
| 21-30-115-018-0000 | 7416 S PHILLIPS AVE | Owned by City - | RT-4 | 7 SOUTH SHORE | Unverified | |
| 21-30-113-018-0000 | 8614 S COLFAX AVE | | RS-3 | 7 SOUTH CHICAGO | Unverified | |
| 21-32-101-016-0000 | 8240 S BURLEY AVE | Owned by City - Owned by City - | RS-3 | 7 SOUTH CHICAGO | Unverified | |
| | | Owned by City - | RS-3 | | Unverified | - |
| 21-32-102-001-0000 21-32-102-012-0000 | 8233 S BURLEY AVE | | B3-1 | 7 SOUTH CHICAGO | | - |
| | 8259 S BURLEY AVE 8641 S YATES BLVD | Owned by City - | | 7 SOUTH CHICAGO | Unverified | - |
| 21-31-324-016-0000 | | Owned by City Y | | 7 SOUTH CHICAGO | Unverified | 2/2/2012 |
| 21-31-314-020-0000 | 8404 S MANISTEE AVE | Owned by City - | RS-3 | 7 SOUTH CHICAGO | Verified | 2/2/2012 - |
| 21-31-107-001-0000 | 2733 E 79TH ST | Owned by City - | B3-2 | 7 SOUTH CHICAGO | Verified | 6/6/2001 - |
| 21-30-312-046-0000 | 7627 S SAGINAW AVE | Owned by City - | RT-4 | 7 SOUTH SHORE | Verified | 7/30/1992 - |
| 21-31-202-046-0000 | 7926 S EXCHANGE AVE | Owned by City - | C1-2 | 7 SOUTH CHICAGO | Unverified | |
| 21-31-204-011-0000 | 3027 E 79TH ST | Owned by City - | RT-4 | 7 SOUTH CHICAGO | Unverified | |
| 21-31-211-022-0000 | 3023 E 80TH ST | Owned by City - | RS-3 | 7 SOUTH CHICAGO | Unverified | - |
| 21-31-220-013-0000 | 2959 E 81ST PL | Owned by City - | RS-3 | 7 SOUTH CHICAGO | Unverified | - |
| 21-31-225-023-0000 | 8222 S MUSKEGON AVE | Owned by City - | RS-3 | 7 SOUTH CHICAGO | Unverified | - |
| 21-30-400-013-0000 | 7747 S BURNHAM AVE | Owned by City - | RT-4 | 7 SOUTH SHORE | Unverified | - |
| 21-32-103-012-0000 | 8238 S MACKINAW AVE | Owned by City - | RS-3 | 7 SOUTH CHICAGO | Unverified | - |
| 21-31-409-027-0000 | 8420 S MUSKEGON AVE | Owned by City - | RS-3 | 7 SOUTH CHICAGO | Unverified | - |
| 20-25-112-005-0000 | 7231 S STONY ISLAND AVE | Owned by City - | C2-2 | 7 SOUTH SHORE | Verified | 7/28/1993 - |
| 21-30-303-005-0000 | 7515 S KINGSTON AVE | Owned by City - | RT-4 | 7 SOUTH SHORE | Unverified | - |
| 21-31-200-016-0000 | 7945 S BURNHAM AVE | Owned by City - | RT-4 | 7 SOUTH CHICAGO | Unverified | |
| 21-30-306-006-0000 | 2719 E 75TH PL | Owned by City - | RT-4 | 7 SOUTH SHORE | Unverified | - |
| 21-30-306-016-0000 | 2716 E 76TH ST | Owned by City - | RT-4 | 7 SOUTH SHORE | Unverified | - |
| 20-25-102-018-0000 | 7124 S RIDGELAND AVE | Owned by City - | RT-4 | 7 SOUTH SHORE | Unverified | - |
| 21-30-316-010-0000 | 2733 E 76TH ST | Owned by City - | RS-2 | 7 SOUTH SHORE | Unverified | - |
| 21-32-103-006-0000 | 8247 S BUFFALO AVE | Owned by City - | RS-3 | 7 SOUTH CHICAGO | Unverified | - |
| 21-31-324-017-0000 | 8643 S YATES BLVD | Owned by City Y | RS-3 | 7 SOUTH CHICAGO | Unverified | - |
| 21-30-303-003-0000 | 2547 E 75TH ST | Owned by City - | B3-2 | 7 SOUTH SHORE | Verified | 8/16/1994 - |
| 20-36-408-012-0000 | 8433 S SOUTH CHICAGO AVE | Owned by City - | M1-2 | 7 SOUTH CHICAGO | Verified | 12/8/1999 - |
| 21-30-122-015-0000 | 2700 E 75TH ST | Owned by City - | B3-3 | 7 SOUTH SHORE | Unverified | - |
| 21-31-203-003-0000 | 7909 S EXCHANGE AVE | Owned by City - | C1-2 | 7 SOUTH CHICAGO | Unverified | - |
| 21-30-407-034-0000 | 2826 E 79TH ST | Owned by City - | B3-2 | 7 SOUTH SHORE | Unverified | - |
| 25-01-433-005-0000 | 2202 E 95TH ST | Owned by City - | RM-6 | 7 SOUTH DEERING | Unverified | - |
| 21-32-102-002-0000 | 8235 S BURLEY AVE | Owned by City - | RS-3 | 7 SOUTH CHICAGO | Unverified | - |
| 20-26-223-023-0000 | 1530 E 74TH ST | Owned by City - | RS-3 | 7 SOUTH SHORE | Partially Verified | 11/14/1989 - |
| 20-25-406-042-0000 | 2301 E 75TH ST | Owned by City - | B3-2 | 7 SOUTH SHORE | Verified | 2/10/2000 - |
| 20-36-408-013-0000 | 8435 S SOUTH CHICAGO AVE | Owned by City - | M1-2 | 7 SOUTH CHICAGO | Verified | 12/8/1999 - |
| 21-31-130-014-0000 | 8230 S BURNHAM AVE | Owned by City - | M1-2 | 7 SOUTH CHICAGO | Unverified | - |
| 21-31-209-027-0000 | 8012 S ESCANABA AVE | Owned by City - | RS-3 | 7 SOUTH CHICAGO | Unverified | - |
| 21-31-217-018-0000 | 8141 S MUSKEGON AVE | Owned by City - | RS-3 | 7 SOUTH CHICAGO | Unverified | - |
| 20-26-222-001-0000 | 1501 E 73RD ST | Owned by City - | RT-4 | 7 SOUTH SHORE | Unverified | - |
| 21-30-327-024-0000 | 2524 E 79TH ST | Owned by City - | B3-2 | 7 SOUTH SHORE | Unverified | - |
| 21-30-410-025-0000 | 2906 E 78TH PL | Owned by City - | RT-4 | 7 SOUTH SHORE | Unverified | = = |
| 21-31-404-005-0000 | 3013 E 83RD ST | Owned by City - | B3-2 | 7 SOUTH CHICAGO | Unverified | - |
| 26-06-105-016-0000 | 8739 S SAGINAW AVE | Owned by City - | RS-3 | 7 SOUTH CHICAGO | Unverified | - |
| 20-36-408-014-0000 | 8437 S SOUTH CHICAGO AVE | Owned by City - | M1-2 | 7 SOUTH CHICAGO | Verified | 12/8/1999 - |
| 21-32-101-017-0000 | 8242 S BURLEY AVE | Owned by City - | RS-3 | 7 SOUTH CHICAGO | Unverified | - |
| 21-32-101-024-0000 | 8258 S BURLEY AVE | Owned by City - | B3-1 | 7 SOUTH CHICAGO | Unverified | - |
| 20-25-123-002-0000 | 7218 S STONY ISLAND AVE | Owned by City - | C2-2 | 7 SOUTH SHORE | Verified | 2/9/1903 - |
| 21-30-116-001-0000 | 2445 E 74TH ST | Owned by City - | RT-4 | 7 SOUTH SHORE | Verified | 4/18/2008 - |
| 21-30-118-003-0000 | 7419 S KINGSTON AVE | Owned by City - | RT-4 | 7 SOUTH SHORE | Unverified | - |
| 21-30-118-004-0000 | 7421 S KINGSTON AVE | Owned by City - | RT-4 | 7 SOUTH SHORE | Unverified | - |
| 21-31-207-040-0000 | 7901 S SOUTH SHORE DR | Owned by City - | B3-3 | 7 SOUTH CHICAGO | Unverified | - |
| 21-30-312-001-0000 | 7607 S SAGINAW AVE | Owned by City - | RT-4 | 7 SOUTH SHORE | Unverified | - |
| 21-31-212-018-0000 | 3007 E 80TH PL | Owned by City - | RS-3 | 7 SOUTH CHICAGO | Unverified | - |
| 20-25-102-003-0000 | 1711 E 71ST ST | Owned by City - | B3-2 | 7 SOUTH SHORE | Unverified | - |
| 20-25-112-011-0000 | 7245 S STONY ISLAND AVE | Owned by City - | C2-2 | 7 SOUTH SHORE | Unverified | - |
| 25-01-409-028-0000 | 9230 S CLYDE AVE | Owned by City - | RS-2 | 7 CALUMET HEIGHTS | Unverified | - |
| 26-06-320-038-0000 | 2727 E 93RD ST | Owned by City - | RS-3 | 7 CALUMET HEIGHTS | Unverified | - |
| 21-30-408-035-0000 | 2866 E 79TH ST | Owned by City - | B3-2 | 7 SOUTH SHORE | Unverified | - |
| 21-31-321-031-0000 | 8526 S MARQUETTE AVE | Owned by City - | RS-3 | 7 SOUTH CHICAGO | Unverified | - |
| 21-31-204-025-0000 | 3010 E 79TH PL | Owned by City - | RS-3 | 7 SOUTH CHICAGO | Unverified | - |
| 26-06-102-035-0000 | 8783 S SOUTH CHICAGO AVE | Owned by City - | RS-3 | 7 SOUTH CHICAGO | Unverified | - |
| 21-30-316-009-0000 | 2731 E 76TH ST | Owned by City - | RS-2 | 7 SOUTH SHORE | Unverified | - |
| 21-31-231-001-0000 | 8201 S HOUSTON AVE | Owned by City - | RS-3 | 7 SOUTH CHICAGO | Unverified | - |
| 21-31-211-034-0000 | 3016 E 80TH PL | Owned by City - | RS-3 | 7 SOUTH CHICAGO | Unverified | - |
| 26-06-103-019-0000 | 8744 S COLFAX AVE | Owned by City - | RS-3 | 7 SOUTH CHICAGO | Unverified | - |
| 21-31-107-008-0000 | 2759 E 79TH ST | Owned by City - | B3-2 | 7 SOUTH CHICAGO | Unverified | - |
| 26-06-105-003-0000 | 8707 S SAGINAW AVE | Owned by City - | B3-1 | 7 SOUTH CHICAGO | Unverified | - |
| 20 00 103 003 0000 | | | | | | |

| 21-31-106-010-0000 | 2723 E 79TH ST | Owned by City - | B3-2 | 7 SOUTH CHICAGO | Unverified | - |
|------------------------------------------|----------------------------------------------|------------------------------------|---------------|-------------------------------------------|----------------------------------|-------------|
| 21-31-316-029-0000 | 8542 S PHILLIPS AVE | Owned by City - | RS-3 | 7 SOUTH CHICAGO | Unverified | - |
| 21-31-322-007-0000 21-31-107-028-0000 | 8519 S MARQUETTE AVE 7928 S BURNHAM AVE | Owned by City - Owned by City - | RS-3 RT-4 | 7 SOUTH CHICAGO 7 SOUTH CHICAGO | Unverified Partially Verified | |
| 21-31-113-037-0000 | 8038 S MARQUETTE AVE | Owned by City - | RS-3 | 7 SOUTH CHICAGO | Unverified | |
| 25-12-419-034-0000 | 10030 S TORRENCE AVE | Owned by City - | C1-1 | 7 SOUTH DEERING | Unverified | - |
| 21-31-305-013-0000 | 8349 S SAGINAW AVE | Owned by City - | C1-1 | 7 SOUTH CHICAGO | Unverified | - |
| 21-31-212-014-0000 | 2957 E 80TH PL | Owned by City - | RS-3 | 7 SOUTH CHICAGO | Unverified Unverified | - |
| 21-31-106-006-0000 21-30-413-018-0000 | 2719 E 79TH ST 3025 E 78TH ST | Owned by City - Owned by City - | B3-2 POS-1 | 7 SOUTH CHICAGO 7 SOUTH SHORE | Partially Verified | |
| 21-30-121-020-0000 | 2662 E 75TH ST | Owned by City - | B3-3 | 7 SOUTH SHORE | Unverified | - |
| 21-31-106-011-0000 | 2725 E 79TH ST | Owned by City - | B3-2 | 7 SOUTH CHICAGO | Unverified | - |
| 21-30-118-008-0000 | 7408 S COLFAX AVE | Owned by City - | RT-4 | 7 SOUTH SHORE | Unverified | - |
| 21-32-102-023-0000 20-36-402-004-0000 | 8258 S BUFFALO AVE 2143 E 83RD ST | Owned by City - Owned by City - | RS-3 B1-1 | 7 SOUTH CHICAGO 7 SOUTH CHICAGO | Unverified Partially Verified | |
| 26-06-112-043-0000 | 8844 S SAGINAW AVE | Owned by City - | RT-4 | 7 SOUTH CHICAGO | Unverified | - |
| 21-30-410-008-0000 | 2925 E 78TH ST | Owned by City - | RT-4 | 7 SOUTH SHORE | Unverified | - |
| 25-12-419-058-0000 | 10018 S TORRENCE AVE | Owned by City - | C1-1 | 7 SOUTH DEERING | Unverified | - |
| 21-31-106-041-0000 | 2715 E 79TH ST | Owned by City - | B3-2 | 7 SOUTH CHICAGO | Unverified Unverified | - |
| 21-31-305-012-0000 21-31-216-042-0000 | 8347 S SAGINAW AVE 8150 S MUSKEGON AVE | Owned by City - Owned by City - | C1-1 RS-3 | 7 SOUTH CHICAGO 7 SOUTH CHICAGO | Unverified | |
| 25-12-423-007-0000 | 10119 S HOXIE AVE | Owned by City - | RS-2 | 7 SOUTH DEERING | Unverified | _ |
| 21-30-302-001-0000 | 2501 E 75TH ST | Owned by City - | B3-2 | 7 SOUTH SHORE | Unverified | - |
| 21-32-102-016-0000 | 8240 S BUFFALO AVE | Owned by City - | RS-3 | 7 SOUTH CHICAGO | Partially Verified | - |
| 21-31-225-002-0000 21-31-201-002-0000 | 2763 E 82ND ST 2853 E 79TH ST | Owned by City - | RS-3 B3-2 | 7 SOUTH CHICAGO 7 SOUTH CHICAGO | Partially Verified | - |
| 21-32-102-018-0000 | 8248 S BUFFALO AVE | Owned by City - Owned by City - | RS-3 | 7 SOUTH CHICAGO | Unverified Unverified | |
| 21-32-102-015-0000 | 8236 S BUFFALO AVE | Owned by City - | RS-3 | 7 SOUTH CHICAGO | Partially Verified | - |
| 26-06-102-033-0000 | 8767 S SOUTH CHICAGO AVE | Owned by City - | RS-3 | 7 SOUTH CHICAGO | Unverified | - |
| 21-31-220-003-0000 | 8147 S EXCHANGE AVE | Owned by City - | C1-2 | 7 SOUTH CHICAGO | Unverified | - |
| 21-31-218-010-0000 21-31-412-010-0000 | 8117 S ESCANABA AVE | Owned by City - | RS-3 | 7 SOUTH CHICAGO | Unverified | - |
| 21-31-412-010-0000 | 8438 S COMMERCIAL AVE 2711 E 79TH ST | Owned by City - Owned by City - | B3-2 B3-2 | 7 SOUTH CHICAGO 7 SOUTH CHICAGO | Unverified Unverified | |
| 20-25-412-007-0000 | 7619 S PAXTON AVE | Owned by City - | RS-2 | 7 SOUTH SHORE | Unverified | - |
| 21-31-130-023-0000 | 2758 E 83RD ST | Owned by City - | B3-2 | 7 SOUTH CHICAGO | Unverified | - |
| 21-30-306-009-0000 | 7565 S EXCHANGE AVE | Owned by City - | RT-4 | 7 SOUTH SHORE | Unverified | - |
| 21-30-402-032-0000 | 2825 E 77TH ST | Owned by City - | RT-4 | 7 SOUTH SHORE | Unverified | - |
| 21-30-412-001-0000 20-25-102-005-0000 | 2859 E 77TH ST 1715 E 71ST ST | Owned by City - Owned by City - | RT-4 B3-2 | 7 SOUTH SHORE 7 SOUTH SHORE | Unverified Unverified | |
| 21-30-415-024-0000 | 7850 S SOUTH SHORE DR | Owned by City - | RM-5 | 7 SOUTH CHICAGO | Partially Verified | - |
| 21-30-408-037-0000 | 2858 E 79TH ST | Owned by City - | B3-2 | 7 SOUTH SHORE | Unverified | - |
| 20-25-102-002-0000 | 1705 E 71ST ST | Owned by City - | B3-2 | 7 SOUTH SHORE | Unverified | - |
| 21-31-218-004-0000 | 2909 E 81ST ST | Owned by City - | RS-3 | 7 SOUTH CHICAGO | Unverified | - |
| 25-12-419-033-0000 21-31-225-009-0000 | 10028 S TORRENCE AVE 2813 E 82ND ST | Owned by City - Owned by City - | C1-1 RS-3 | 7 SOUTH DEERING 7 SOUTH CHICAGO | Unverified Unverified | - |
| 25-12-419-059-0000 | 10020 S TORRENCE AVE | Owned by City - | C1-1 | 7 SOUTH DEERING | Unverified | |
| 21-30-304-029-0000 | 7539 S COLFAX AVE | Owned by City - | RT-4 | 7 SOUTH SHORE | Unverified | - |
| 21-31-225-008-0000 | 2811 E 82ND ST | Owned by City - | RS-3 | 7 SOUTH CHICAGO | Unverified | - |
| 21-31-106-023-0000 | 7953 S MARQUETTE AVE | Owned by City - | RT-4 | 7 SOUTH CHICAGO | Unverified | - |
| 21-31-115-004-0000 25-12-419-035-0000 | 8013 S MANISTEE AVE 10032 S TORRENCE AVE | Owned by City - Owned by City - | RS-3 C1-1 | 7 SOUTH CHICAGO 7 SOUTH DEERING | Unverified Unverified | |
| 21-31-227-003-0000 | 8209 S ESCANABA AVE | Owned by City - | RS-3 | 7 SOUTH CHICAGO | Unverified | |
| 21-31-107-029-0000 | 7930 S BURNHAM AVE | Owned by City - | RT-4 | 7 SOUTH CHICAGO | Unverified | - |
| 21-31-129-042-0000 | 2718 E 83RD ST | Owned by City - | B3-2 | 7 SOUTH CHICAGO | Partially Verified | - |
| 21-31-305-014-0000 | 8353 S SAGINAW AVE | Owned by City - | C1-1 | 7 SOUTH CHICAGO | Unverified | - |
| 20-36-206-006-0000 21-30-408-038-0000 | 2325 E 79TH ST 2860 E 79TH ST | Owned by City - Owned by City - | B3-2 B3-2 | 7 SOUTH CHICAGO 7 SOUTH SHORE | Unverified Unverified | |
| 25-12-419-032-0000 | 10024 S TORRENCE AVE | Owned by City - | C1-1 | 7 SOUTH DEERING | Unverified | - |
| 21-31-227-031-0000 | 8220 S EXCHANGE AVE | Owned by City - | C1-2 | 7 SOUTH CHICAGO | Unverified | - |
| 21-30-400-020-0000 | 7714 S EXCHANGE AVE | Owned by City - | B3-2 | 7 SOUTH SHORE | Unverified | - |
| 21-30-408-034-0000 20-35-107-015-0000 | 2864 E 79TH ST 8059 S COTTAGE GROVE AVE | Owned by City - Owned by City Y | B3-2 C2-2 | 7 SOUTH SHORE 8 CHATHAM | Unverified | - |
| 20-25-133-012-0000 | 1744 E 75TH ST | Owned by City Y Owned by City - | C1-2 | 8 SOUTH SHORE | Partially Verified Unverified | |
| 20-25-403-004-0000 | 2157 E 75TH ST | Owned by City - | C1-2 | 8 SOUTH SHORE | Unverified | - |
| 20-26-127-017-0000 | 1006 E 75TH ST | Owned by City - | B3-2 | 8 GREATER GRAND CROSSING | Unverified | - |
| 20-26-229-025-0000 | 1524 E 74TH PL | Owned by City - | RS-3 | 8 SOUTH SHORE | Unverified | - |
| 20-26-316-004-0000 20-26-403-023-0000 | 7713 S DOBSON AVE 7520 S DANTE AVE | Owned by City - Owned by City - | RS-3 RS-3 | 8 GREATER GRAND CROSSING 8 SOUTH SHORE | Unverified Unverified | |
| 25-02-303-009-0000 | 9129 S ELLIS AVE | Owned by City - | RS-3 | 8 BURNSIDE | Unverified | - |
| 25-03-407-018-0000 | 704 E 92ND ST | Owned by City - | RS-3 | 8 CHATHAM | Unverified | - |
| 25-11-103-004-0000 | 1109 E 95TH ST | Owned by City - | C1-1 | 8 PULLMAN | Unverified | - |
| 25-11-300-034-0000 25-02-311-042-0000 | 915 E 99TH ST 1022 E 93RD ST | Owned by City - Owned by City - | C3-1 B3-1 | 8 PULLMAN 8 BURNSIDE | Verified Unverified | 4/27/2001 - |
| 25-01-215-024-0000 | 8803 S OGLESBY AVE | Owned by City - | RS-2 | 8 CALUMET HEIGHTS | Unverified | - |
| 25-03-203-043-0000 | 8720 S COTTAGE GROVE AVE | Owned by City - | B3-2 | 8 CHATHAM | Unverified | - |
| 25-02-300-005-0000 | 9113 S COTTAGE GROVE AVE | Owned by City Y | RT-4 | 8 CHATHAM | Partially Verified | |
| 20-26-418-043-0000 | 7746 S ANTHONY AVE | Owned by City - | C3-1 | 8 AVALON PARK | Verified | 2/14/2002 - |
| 20-25-329-034-0000 20-26-303-005-0000 | 1844 E 79TH ST 947 E 75TH ST | Owned by City - Owned by City - | B3-2 C1-2 | 8 SOUTH SHORE 8 GREATER GRAND CROSSING | Unverified Unverified | - |
| 20-26-304-005-0000 | 7519 S ELLIS AVE | Owned by City - | RS-3 | 8 GREATER GRAND CROSSING | Unverified | - |
| 20-26-304-019-0000 | 7514 S DOBSON AVE | Owned by City - | RS-3 | 8 GREATER GRAND CROSSING | Unverified | - |
| 20-26-417-034-0000 | 7752 S AVALON AVE | Owned by City - | RS-3 | 8 AVALON PARK | Unverified | - |
| 20-26-418-016-0000 | 7718 S ANTHONY AVE | Owned by City - | M1-2 | 8 AVALON PARK | Unverified | - |
| 20-26-418-017-0000 25-02-117-047-0000 | 7730 S ANTHONY AVE 9039 S GREENWOOD AVE | Owned by City - Owned by City - | M1-2 RS-3 | 8 AVALON PARK 8 BURNSIDE | Unverified Unverified | - |
| 25-02-117-047-0000 | 9657 S COTTAGE GROVE AVE | Owned by City - | M3-3 | 8 PULLMAN | Unverified | - - |
| 25-11-103-005-0000 | 1113 E 95TH ST | Owned by City - | C1-1 | 8 PULLMAN | Unverified | - |
| 25-02-400-013-0000 | 9137 S WOODLAWN AVE | Owned by City - | RS-3 | 8 BURNSIDE | Unverified | Ē |
| 25-02-414-014-0000 20-25-324-010-0000 | 9325 S AVALON AVE 7827 S STONY ISLAND AVE | Owned by City - Owned by City - | RS-3 C2-2 | 8 BURNSIDE 8 SOUTH SHORE | Unverified Unverified | ÷ . |
| 20-25-324-010-0000 | 8032 S COTTAGE GROVE AVE | Owned by City - | B3-2 | 8 CHATHAM | Unverified | |
| 20-35-118-029-0000 | 8136 S DOBSON AVE | Owned by City - | C1-2 | 8 CHATHAM | Unverified | - |
| 20-36-217-023-0000 | 8112 S CLYDE AVE | Owned by City - | RS-3 | 8 SOUTH CHICAGO | Unverified | - |
| 20-25-133-024-0000 | 1749 E 74TH ST | Owned by City - | RS-3 | 8 SOUTH SHORE | Verified | 1/22/2002 - |
| 20-26-418-042-0000 20-35-123-018-0000 | 7744 S ANTHONY AVE 8220 S ELLIS AVE | Owned by City - Owned by City - | C3-1 RT-4 | 8 AVALON PARK 8 CHATHAM | Unverified | ÷ . |
| 20-35-123-018-0000 | 8224 S ELLIS AVE | Owned by City - | RT-4 | 8 CHATHAM | Unverified Unverified | |
| 20-35-209-029-0000 | 8038 S KIMBARK AVE | Owned by City - | RS-2 | 8 AVALON PARK | Verified | 5/8/2018 - |
| 25-11-100-033-0000 | 9661 S COTTAGE GROVE AVE | Owned by City - | M3-3 | 8 PULLMAN | Unverified | - |
| 25-02-400-003-0000 | 9109 S WOODLAWN AVE | Owned by City - | RS-3 | 8 BURNSIDE | Unverified | - |
| 25-02-414-005-0000 | 1243 E 93RD ST | Owned by City - | RS-3 | 8 BURNSIDE | Unverified | - |
| | | | | | | |

| 20-25-326-035-0000 | 1712 E 79TH ST | Owned by City - | B3-2 | 8 SOUTH SHORE | Unverified | |
|------------------------------------------|----------------------------------------------|------------------------------------|----------------|-------------------------------------------|----------------------------------|-------------|
| 20-35-112-002-0000 20-26-218-010-0000 | 8007 S DOBSON AVE 7312 S KENWOOD AVE | Owned by City - | RS-3 RS-3 | 8 CHATHAM | Unverified Unverified | - |
| 20-36-315-012-0000 | 8435 S EUCLID AVE | Owned by City - Owned by City - | RS-2 | 8 SOUTH SHORE 8 AVALON PARK | Unverified | |
| 20-36-329-022-0000 | 8653 S CONSTANCE AVE | Owned by City - | B3-1 | 8 AVALON PARK | Unverified | |
| 20-36-329-024-0000 | 8659 S CONSTANCE AVE | Owned by City - | B3-1 | 8 AVALON PARK | Unverified | - |
| 20-26-323-102-0000 | 7824 S WOODLAWN AVE | Owned by City - | RT-4 | 8 AVALON PARK | Unverified | |
| 20-26-403-039-0000 | 1420 E 76TH ST | Owned by City - | RS-3 | 8 SOUTH SHORE | Unverified | |
| 20-35-123-036-0000 | 8203 S INGLESIDE AVE | Owned by City - | RT-4 | 8 CHATHAM | Unverified | |
| 25-03-223-029-0000 | 730 E 90TH ST | Owned by City - | RS-3 | 8 CHATHAM | Unverified | |
| 25-02-400-034-0000 | 9138 S AVALON AVE | Owned by City - Owned by City - | RS-3 | 8 BURNSIDE | Unverified | 6/12/1980 - |
| 25-02-411-032-0000 20-25-324-011-0000 | 9242 S HARPER AVE 7829 S STONY ISLAND AVE | Owned by City - Owned by City - | RS-2 C2-2 | 8 CALUMET HEIGHTS 8 SOUTH SHORE | Verified Unverified | 6/12/1980 - |
| 20-26-124-030-0000 | 834 E 75TH ST | Owned by City - | B3-2 | 8 GREATER GRAND CROSSING | Unverified | |
| 20-35-118-030-0000 | 8146 S DOBSON AVE | Owned by City - | C1-2 | 8 CHATHAM | Unverified | _ |
| 20-26-323-082-0000 | 7900 S WOODLAWN AVE | Owned by City - | C1-2 | 8 AVALON PARK | Unverified | |
| 20-36-420-004-0000 | 8513 S CRANDON AVE | Owned by City - | RS-3 | 8 SOUTH CHICAGO | Unverified | |
| 25-02-112-023-0000 | 816 E 91ST ST | Owned by City - | RT-4 | 8 CHATHAM | Unverified | |
| 25-11-117-023-0000 | 9821 S COTTAGE GROVE AVE | Owned by City - | B3-1 | 8 PULLMAN | Unverified | |
| 25-02-318-007-0000 | 9457 S COTTAGE GROVE AVE | Owned by City - | C1-2 | 8 BURNSIDE | Unverified | |
| 25-02-400-004-0000 | 9111 S WOODLAWN AVE | Owned by City - | RS-3 C1-2 | 8 BURNSIDE 8 GREATER GRAND CROSSING | Unverified | |
| 20-26-302-001-0000 20-25-136-085-0000 | 901 E 75TH ST 7459 S BALDWIN AVE | Owned by City - Owned by City - | RS-3 | 8 SOUTH SHORE | Unverified Unverified | |
| 25-02-417-010-0000 | 1537 E 93RD ST | Owned by City - | RS-3 | 8 CALUMET HEIGHTS | Verified | 3/21/2006 - |
| 20-26-418-018-0000 | 7732 S ANTHONY AVE | Owned by City - | M1-2 | 8 AVALON PARK | Unverified | |
| 20-35-219-026-0000 | 8120 S DORCHESTER AVE | Owned by City - | RS-2 | 8 AVALON PARK | Unverified | |
| 25-03-223-028-0000 | 728 E 90TH ST | Owned by City - | RS-3 | 8 CHATHAM | Unverified | |
| 25-11-103-003-0000 | 1107 E 95TH ST | Owned by City - | C1-1 | 8 PULLMAN | Unverified | |
| 25-02-312-042-0000 | 1058 E 93RD ST | Owned by City - | B3-1 | 8 BURNSIDE | Unverified | |
| 25-02-400-005-0000 | 9113 S WOODLAWN AVE | Owned by City - | RS-3 | 8 BURNSIDE | Unverified | |
| 25-01-215-023-0000 | 8801 S OGLESBY AVE | Owned by City - | RS-2 RS-2 | 8 CALUMET HEIGHTS 8 CALUMET HEIGHTS | Unverified Unverified | |
| 25-01-215-025-0000 20-25-133-013-0000 | 8807 S OGLESBY AVE 1744 E 75TH ST | Owned by City - Owned by City - | C1-2 | 8 SOUTH SHORE | Unverified | |
| 20-25-326-034-0000 | 1710 E 79TH ST | Owned by City - | B3-2 | 8 SOUTH SHORE | Unverified | _ |
| 20-25-324-016-0000 | 7841 S STONY ISLAND AVE | Owned by City - | C2-2 | 8 SOUTH SHORE | Unverified | |
| 20-25-329-032-0000 | 1840 E 79TH ST | Owned by City - | B3-2 | 8 SOUTH SHORE | Unverified | |
| 20-35-104-008-0000 | 7931 S ELLIS AVE | Owned by City - | RS-3 | 8 CHATHAM | Unverified | |
| 20-36-329-021-0000 | 8651 S CONSTANCE AVE | Owned by City - | B3-1 | 8 AVALON PARK | Unverified | |
| 20-36-329-023-0000 | 8655 S CONSTANCE AVE | Owned by City - | B3-1 | 8 AVALON PARK | Unverified | |
| 20-26-304-034-0000 | 1026 E 76TH ST | Owned by City - | RS-3 | 8 GREATER GRAND CROSSING | Unverified | - |
| 20-26-115-001-0000 20-26-403-025-0000 | 7309 S COTTAGE GROVE AVE 7528 S DANTE AVE | Owned by City - | C1-2 RS-3 | 8 GREATER GRAND CROSSING 8 SOUTH SHORE | Unverified Unverified | |
| 25-02-400-027-0000 | 9114 S AVALON AVE | Owned by City - Owned by City - | RS-3 | 8 BURNSIDE | Unverified | |
| 25-02-406-005-0000 | 9211 S WOODLAWN AVE | Owned by City - | RS-3 | 8 BURNSIDE | Unverified | - |
| 25-02-412-045-0000 | 9249 S HARPER AVE | Owned by City - | B3-2 | 8 CALUMET HEIGHTS | Unverified | |
| 25-02-415-038-0000 | 9352 S KENWOOD AVE | Owned by City - | RS-3 | 8 BURNSIDE | Unverified | |
| 20-23-420-020-0000 | 1317 E 71ST ST | Owned by City - | RS-3 | 8 SOUTH SHORE | Verified | 7/17/1975 - |
| 20-25-324-015-0000 | 7839 S STONY ISLAND AVE | Owned by City - | C2-2 | 8 SOUTH SHORE | Unverified | |
| 20-26-115-008-0000 | 7357 S COTTAGE GROVE AVE | Owned by City - | B3-2 | 8 GREATER GRAND CROSSING | Unverified | - |
| 20-26-418-019-0000 25-11-100-034-0000 | 7734 S ANTHONY AVE | Owned by City - Owned by City - | M1-2 M3-3 | 8 AVALON PARK | Unverified Unverified | - |
| 25-11-103-002-0000 | 9661 S COTTAGE GROVE AVE 1105 E 95TH ST | Owned by City - | C1-1 | 8 PULLMAN 8 PULLMAN | Unverified | |
| 25-02-400-028-0000 | 9116 S AVALON AVE | Owned by City - | RS-3 | 8 BURNSIDE | Unverified | _ |
| 25-02-417-019-0000 | 9334 S HARPER AVE | Owned by City - | RS-3 | 8 CALUMET HEIGHTS | Unverified | _ |
| 20-26-304-030-0000 | 7546 S DOBSON AVE | Owned by City - | RS-3 | 8 GREATER GRAND CROSSING | Partially Verified | |
| 20-35-208-026-0000 | 8028 S AVALON AVE | Owned by City - | RS-2 | 8 AVALON PARK | Unverified | |
| 20-25-402-021-0000 | 7500 S MERRILL AVE | Owned by City - | B3-2 | 8 SOUTH SHORE | Unverified | |
| 20-26-124-033-0000 | 848 E 75TH ST | Owned by City - | B3-2 | 8 GREATER GRAND CROSSING | Partially Verified | |
| 20-26-321-021-0000 | 7932 S DOBSON AVE | Owned by City - | RS-3 | 8 CHATHAM | Unverified | - |
| 20-26-213-021-0000 25-02-406-025-0000 | 1316 E 73RD ST 9224 S AVALON AVE | Owned by City - Owned by City - | RS-3 RS-3 | 8 SOUTH SHORE 8 BURNSIDE | Partially Verified Unverified | |
| 20-35-117-026-0000 | 8156 S ELLIS AVE | Owned by City - | RT-4 | 8 CHATHAM | Unverified | |
| 20-36-103-006-0000 | 1839 E 79TH ST | Owned by City - | B3-2 | 8 SOUTH CHICAGO | Partially Verified | |
| 20-25-327-033-0000 | 1740 E 79TH ST | Owned by City - | B3-2 | 8 SOUTH SHORE | Unverified | |
| 20-35-117-025-0000 | 8154 S ELLIS AVE | Owned by City - | RT-4 | 8 CHATHAM | Unverified | |
| 25-02-417-013-0000 | 9316 S HARPER AVE | Owned by City - | RS-3 | 8 CALUMET HEIGHTS | Unverified | |
| 20-26-309-007-0000 | 7625 S MARYLAND AVE | Owned by City - | RS-3 | 8 GREATER GRAND CROSSING | Partially Verified | |
| 20-35-124-037-0000 25-02-400-014-0000 | 1109 E 82ND ST 9141 S WOODLAWN AVE | Owned by City - | B3-1 | 8 AVALON PARK | Unverified | - |
| 20-25-327-034-0000 | 1744 E 79TH ST | Owned by City - Owned by City - | RS-3 B3-2 | 8 BURNSIDE 8 SOUTH SHORE | Partially Verified Unverified | - |
| 20-25-327-032-0000 | 1738 E 79TH ST | Owned by City - | B3-2 | 8 SOUTH SHORE | Unverified | _ |
| 25-02-417-015-0000 | 9322 S HARPER AVE | Owned by City - | RS-3 | 8 CALUMET HEIGHTS | Unverified | - |
| 20-26-221-006-0000 | 7317 S DANTE AVE | Owned by City - | RS-3 | 8 SOUTH SHORE | Unverified | - |
| 20-25-327-036-0000 | 1748 E 79TH ST | Owned by City - | B3-2 | 8 SOUTH SHORE | Unverified | - |
| 25-01-205-010-0000 | 8700 S CRANDON AVE | Owned by City - | B3-2 | 8 CALUMET HEIGHTS | Unverified | - |
| 20-25-403-035-0000 | 2151 E 75TH ST | Owned by City - | C1-2 | 8 SOUTH SHORE | Unverified | - |
| 20-26-312-009-0000 | 7725 S MARYLAND AVE 9003 S DAUPHIN AVE | Owned by City - | RS-3 RT-4 | 8 GREATER GRAND CROSSING 8 BURNSIDE | Partially Verified Unverified | - |
| 25-02-113-002-0000 20-26-308-026-0000 | 7618 S MARYLAND AVE | Owned by City - Owned by City - | RS-3 | 8 GREATER GRAND CROSSING | Unverified | |
| 20-25-402-022-0000 | 7502 S MERRILL AVE | Owned by City - | B3-2 | 8 SOUTH SHORE | Unverified | - |
| 25-03-227-018-0000 | 706 E 90TH PL | Owned by City - | RS-2 | 8 CHATHAM | Unverified | |
| 20-26-425-005-0000 | 7813 S AVALON AVE | Owned by City - | RS-3 | 8 AVALON PARK | Unverified | |
| 20-26-304-004-0000 | 7515 S ELLIS AVE | Owned by City - | RS-3 | 8 GREATER GRAND CROSSING | Unverified | |
| 20-35-109-023-0000 | 8030 S INGLESIDE AVE | Owned by City - | RS-3 | 8 CHATHAM | Unverified | - |
| 25-01-324-024-0000 25-03-407-012-0000 | 1814 E 95TH ST 729 E 91ST PL | Owned by City - Owned by City - | PD 484 RS-3 | 8 SOUTH DEERING 8 CHATHAM | Unverified Unverified | - |
| 25-03-407-012-0000 25-02-108-006-0000 | 729 E 9151 PL 8939 S DAUPHIN AVE | Owned by City - Owned by City - | RS-3 RT-4 | 8 BURNSIDE | Partially Verified | |
| 20-26-417-024-0000 | 7742 S AVALON AVE | Owned by City - | RS-3 | 8 AVALON PARK | Unverified | - |
| 20-26-124-032-0000 | 844 E 75TH ST | Owned by City - | B3-2 | 8 GREATER GRAND CROSSING | Partially Verified | |
| 25-03-219-031-0000 | 742 E 89TH PL | Owned by City - | B3-2 | 8 CHATHAM | Unverified | - |
| 20-35-118-039-0000 | 8153 S ELLIS AVE | Owned by City - | RT-4 | 8 CHATHAM | Unverified | - |
| 25-02-312-037-0000 | 1042 E 93RD ST | Owned by City - | B3-1 | 8 BURNSIDE | Unverified | - |
| 25-11-100-039-0000 | 9649 S COTTAGE GROVE AVE | Owned by City - | M3-3 RS-3 | 8 PULLMAN | Unverified | - |
| 25-03-227-014-0000 20-26-124-031-0000 | 741 E 90TH ST 840 E 75TH ST | Owned by City - Owned by City - | RS-3 B3-2 | 8 CHATHAM 8 GREATER GRAND CROSSING | Unverified Partially Verified | - - |
| 25-02-315-012-0000 | 9339 S COTTAGE GROVE AVE | Owned by City - | C1-2 | 8 CHATHAM | Partially Verified | |
| 20-26-308-025-0000 | 7616 S MARYLAND AVE | Owned by City - | RS-3 | 8 GREATER GRAND CROSSING | Unverified | - |
| 20-26-403-042-0000 | 7510 S DANTE AVE | Owned by City - | B3-2 | 8 SOUTH SHORE | Partially Verified | |
| 20-35-223-038-0000 | | | C2 2 | 8 AVALON PARK | Universitied | |
| | 8150 S STONY ISLAND AVE | Owned by City - | C2-2 | | Unverified | - |
| 20-26-403-017-0000 | 7535 S DORCHESTER AVE | Owned by City - | RS-3 | 8 SOUTH SHORE | Partially Verified | - - |
| 20-26-403-017-0000 25-03-226-006-0000 | | | | | | - - - |

| 20-26-220-023-0000 25-02-406-042-0000 25-11-100-027-0000 | | | | | | |
|-------------------------------------------------------------------------------------------------------------------------------------------------------------------------------------------------------------------------------------------------------------------------------------------------------------------------------------------------------------------------------------------------------------------------------------------------------------------------------------------------------------------------------------------------------------------------------------------------------------------------------------------------------------------------------------------------------------------------------------------------------------------------------------------------------------------------------------------------------------------------------------------------------------------------------------------|--------------------------------------------------------------------------------------------------------------------------------------------------------------------------------------------------------------------------------------------------------------------------------------------------------------------------------------------------------------------------------------------------------------------------------------------------------------------------------------------------------------------------------------------------------------------------------------------------------------------------------------------------------------------------------------------------------------------------------------------------------------------------------------------------------------------------------------------------------------------------------------------------------------------------------------------------------------------------------------------------------------------------------------------------------------------------------------------------------------------------------------------------------------------------------------------------------------------------------------------------------------------------------------------------------------------------------------------------------------------------------------------------------------------------------------------------------------------------------------------------------------------------------------------------------------------------------------------------------------------------------------------------------------------------------------------------------------------------------------------------------------------------------------------------------------------------------------------------------------------------------------------------------------------------------------------------------------------------------------------------------------------------------------------------------------------------------------------------------------------------------|---------------------------------------------------------------------------------------------------------------------------------------------------------------------------------------------------------------------------------------------------------------------------------------------------------------------------------------------------------------------------------------------------------------------------------------------------------------------------------------------------------------------------------------------------------------------------------------------------------------------------------------------------------------------------------------------------------------------------------------------------------------------------------------------------------------------------------------------------------------------------------------------------------------------------------------------------------------------------------------------------------------------------------------------------------------------------------------------------------------------------------------------------------------------------------------------|------------------------------------------------------------------------------------------------------------------------------------------------------------------------------|--------------------------------------------------------------------------------------------------------------------------------------------------------------------------------------------------------------------------------------------------------------------------------------------------------------------------------------------------------------------------------------------------------------------------------------------------------------------------------------------------------------------------------------------------------------------------------------------------------------------------------------------------------------------------------------------------------------------------------------------------------------------------------------------------------------------------------------------------------------------------------------------------------------------------------------------------------------------------------------------------------------------------------------------------------------------------------------------------------------------------------------------------------------------------------------------------------------------------------------------------------------------------------------------------------------------------------------------------------------------------------------------------------------------------------------------------------------------------------------------------------------------------------------------------------------------------------------------------------------------------------------------------------------------------------------------------------------------------------------------------------------------------------------------------------------------------------------------------------------------------------------------------------------------------------------------------------------------------------------------------------------------------------------------------------------------------------------------------------------------------------|------------------------------------------------------------------------------------------------------------------------------------------------------------------------------------------------------------------------------------------------------------------------------------------------------------------------------------------------------------------------------------------------------------------------------------------------------------------------------------------------------------------------------------------------------------------------------------------------------------------------------------------------------------------------------------------------------------------------------------------------------------------|-------------------------------------------------------------------------|
| 25-11-100-027-0000 | 7306 S DANTE AVE | Owned by City - | RS-3 | 8 SOUTH SHORE | Partially Verified | |
| | 1220 E 93RD ST | Owned by City - | RS-3 | 8 BURNSIDE | Partially Verified | |
| | 9645 S COTTAGE GROVE AVE | Owned by City - | M3-3 | 8 PULLMAN | Unverified | - |
| 20-26-220-022-0000 | 7302 S DANTE AVE | Owned by City - | RS-3 | 8 SOUTH SHORE | Partially Verified | - |
| 20-26-305-004-0000 | 1041 E 75TH ST | Owned by City - | C1-2 | 8 GREATER GRAND CROSSING | Unverified | |
| 20-26-419-001-0000 | 1302 E 78TH ST | Owned by City - | M1-2 | 8 AVALON PARK | Partially Verified | _ |
| 20-35-118-038-0000 | 8155 S ELLIS AVE | Owned by City - | RT-4 | 8 CHATHAM | Unverified | _ |
| 25-02-309-022-0000 | 928 E 93RD ST | Owned by City - | C1-1 | 8 BURNSIDE | Unverified | |
| 20-35-117-027-0000 | | | | | | |
| | 8158 S ELLIS AVE | Owned by City - | RT-4 | 8 CHATHAM | Unverified | - |
| 25-02-310-013-0000 | 9239 S DREXEL AVE | Owned by City - | RS-3 | 8 BURNSIDE | Unverified | - |
| 20-26-316-008-0000 | 7723 S DOBSON AVE | Owned by City - | RS-3 | 8 GREATER GRAND CROSSING | Unverified | - |
| 20-26-126-032-0000 | 946 E 75TH ST | Owned by City - | B3-2 | 8 GREATER GRAND CROSSING | Unverified | - |
| 25-02-113-001-0000 | 9001 S DAUPHIN AVE | Owned by City - | RT-4 | 8 BURNSIDE | Unverified | - |
| 25-02-309-006-0000 | 917 E 92ND PL | Owned by City - | RS-3 | 8 BURNSIDE | Partially Verified | - |
| 20-26-203-014-0000 | 1526 E 71ST PL | Owned by City - | RT-4 | 8 SOUTH SHORE | Unverified | _ |
| 25-02-315-020-0000 | 9350 S DAUPHIN AVE | Owned by City - | C1-2 | 8 CHATHAM | Unverified | _ |
| 25-02-113-003-0000 | 9005 S DAUPHIN AVE | Owned by City - | RT-4 | 8 BURNSIDE | Unverified | |
| 20-34-223-024-0000 | 8116 S COTTAGE GROVE AVE | Owned by City - | B3-2 | 8 CHATHAM | Unverified | |
| | | | | | Unverified | |
| 20-26-300-037-0000 | 818 E 76TH ST | Owned by City - | RS-3 | 8 GREATER GRAND CROSSING | | - |
| 25-02-313-002-0000 | 9205 S GREENWOOD AVE | Owned by City - | RS-3 | 8 BURNSIDE | Unverified | - |
| 25-02-318-005-0000 | 9445 S COTTAGE GROVE AVE | Owned by City - | C1-2 | 8 BURNSIDE | Partially Verified | - |
| 25-02-312-039-0000 | 1050 E 93RD ST | Owned by City - | B3-1 | 8 BURNSIDE | Unverified | - |
| 25-02-309-005-0000 | 915 E 93RD ST | Owned by City - | M1-1 | 8 BURNSIDE | Partially Verified | |
| 20-35-118-040-0000 | 8151 S ELLIS AVE | Owned by City - | RT-4 | 8 CHATHAM | Unverified | - |
| 20-26-403-041-0000 | 1425 E 75TH ST | Owned by City - | B3-2 | 8 SOUTH SHORE | Partially Verified | _ |
| 20-26-225-008-0000 | 7433 S KIMBARK AVE | Owned by City - | RS-3 | 8 SOUTH SHORE | Unverified | _ |
| 25-02-315-025-0000 | 9351 S COTTAGE GROVE AVE | Owned by City - | C1-2 | 8 CHATHAM | Unverified | |
| 20-26-404-018-0000 | 7526 S BLACKSTONE AVE | Owned by City - | RS-3 | 8 SOUTH SHORE | Unverified | |
| | | | | | | |
| 25-02-108-003-0000 | 8923 S DAUPHIN AVE | Owned by City - | RS-3 | 8 BURNSIDE | Partially Verified | - |
| 20-34-223-025-0000 | 8120 S COTTAGE GROVE AVE | Owned by City - | B3-2 | 8 CHATHAM | Unverified | - |
| 20-26-229-010-0000 | 7423 S BLACKSTONE AVE | Owned by City - | RS-3 | 8 SOUTH SHORE | Unverified | - |
| 20-36-114-031-0000 | 8141 S ANTHONY AVE | Owned by City - | M1-2 | 8 AVALON PARK | Unverified | - |
| 20-26-303-016-0000 | 7537 S INGLESIDE AVE | Owned by City - | RS-3 | 8 GREATER GRAND CROSSING | Unverified | |
| 25-02-400-020-0000 | 9159 S WOODLAWN AVE | Owned by City - | RS-3 | 8 BURNSIDE | Unverified | |
| 20-35-200-043-0000 | 7954 S AVALON AVE | Owned by City - | RS-2 | 8 AVALON PARK | Unverified | _ |
| 20-26-125-027-0000 | 900 E 75TH ST | | B3-2 | 8 GREATER GRAND CROSSING | | |
| | | Owned by City - | | | Partially Verified | - |
| 20-26-319-006-0000 | 7817 S DREXEL AVE | Owned by City - | RS-3 | 8 GREATER GRAND CROSSING | Unverified | - |
| 25-22-304-036-0000 | 142 E 116TH ST | Owned by City - | RS-3 | 9 WEST PULLMAN | Unverified | - |
| 25-35-100-010-0000 | 500 E 134TH ST | Owned by City - | RS-3 | 9 RIVERDALE | Unverified | - |
| 25-22-317-015-0000 | 354 E 118TH ST | Owned by City - | M1-1 | 9 WEST PULLMAN | Verified | 8/10/1983 - |
| 25-27-200-009-0000 | 12256 S COTTAGE GROVE AVE | Owned by City - | M3-3 | 9 RIVERDALE | Verified | 6/21/2007 - |
| | 9418 S BURNSIDE AVE | | RS-3 | 9 ROSELAND | Verified | 1/2/1996 - |
| 25-03-433-007-0000 | | Owned by City - | | | | |
| 25-15-303-009-0000 | 10717 S EDBROOKE AVE | Owned by City - | RS-3 | 9 ROSELAND | Verified | 9/27/1990 - |
| 25-28-415-006-0000 | 12319 S EDBROOKE AVE | Owned by City - | RS-2 | 9 WEST PULLMAN | Unverified | - |
| 25-22-301-006-0000 | 11527 S MICHIGAN AVE | Owned by City - | C1-1 | 9 WEST PULLMAN | Unverified | |
| 25-22-301-050-0000 | 11507 S MICHIGAN AVE | Owned by City - | C1-1 | 9 WEST PULLMAN | Unverified | _ |
| 25-22-301-051-0000 | 11507 S MICHIGAN AVE | Owned by City - | C1-1 | 9 WEST PULLMAN | Unverified | _ |
| 25-15-118-008-0000 | 10521 S STATE ST | Owned by City - | RS-3 | 9 ROSELAND | Unverified | |
| | | | | | | - |
| 25-15-119-058-0000 | 10600 S MICHIGAN AVE | Owned by City - | RS-3 | 9 ROSELAND | Unverified | - |
| 25-15-120-001-0000 | 10501 S MICHIGAN AVE | Owned by City - | C1-1 | 9 ROSELAND | Unverified | - |
| 25-34-106-020-0000 | 13013 S EBERHART AVE | Owned by City - | C2-1 | 9 RIVERDALE | Unverified | - |
| 25-27-102-029-0000 | 11940 S MICHIGAN AVE | Owned by City - | B3-1 | 9 WEST PULLMAN | Unverified | |
| 25-22-320-024-0000 | 11840 S MICHIGAN AVE | Owned by City - | B3-2 | 9 WEST PULLMAN | Unverified | _ |
| 25-22-320-025-0000 | 11846 S MICHIGAN AVE | Owned by City - | B3-2 | 9 WEST PULLMAN | Unverified | _ |
| 25-22-321-004-0000 | 11841 S MICHIGAN AVE | | B3-2 | 9 WEST PULLMAN | Unverified | |
| | | Owned by City - | | | | - |
| 25-03-400-012-0000 | 429 E 91ST ST | Owned by City - | RS-2 | 9 CHATHAM | Unverified | - |
| 25-15-309-023-0000 | 10822 S MICHIGAN AVE | Owned by City - | B3-2 | 9 ROSELAND | Unverified | - |
| 25-15-318-019-0000 | 10947 S MICHIGAN AVE | Owned by City - | B3-2 | 9 ROSELAND | Unverified | - |
| 25-09-412-008-0000 | 10023 S WENTWORTH AVE | | | | | |
| | 10023 3 WEINT WORTH AVE | Owned by City - | RS-2 | 9 ROSELAND | Unverified | - |
| 25-09-422-025-0000 | 10120 S LAFAYETTE AVE | | RS-2 RS-2 | 9 ROSELAND 9 ROSELAND | Unverified Unverified | |
| 25-09-422-025-0000 25-03-433-008-0000 | | Owned by City - Owned by City - | | | | |
| 25-03-433-008-0000 | 10120 S LAFAYETTE AVE 9424 S BURNSIDE AVE | Owned by City - Owned by City - Owned by City - | RS-2 RS-3 | 9 ROSELAND 9 ROSELAND | Unverified Unverified | - - - - |
| 25-03-433-008-0000 25-10-310-035-0000 | 10120 S LAFAYETTE AVE 9424 S BURNSIDE AVE 10059 S MICHIGAN AVE | Owned by City - Owned by City - Owned by City - Owned by City - | RS-2 RS-3 C1-1 | 9 ROSELAND 9 ROSELAND 9 ROSELAND | Unverified Unverified Unverified | |
| 25-03-433-008-0000 25-10-310-035-0000 25-15-322-027-0000 | 10120 S LAFAYETTE AVE 9424 S BURNSIDE AVE 10059 S MICHIGAN AVE 11038 S EDBROOKE AVE | Owned by City - | RS-2 RS-3 C1-1 RT-4 | 9 ROSELAND 9 ROSELAND 9 ROSELAND 9 ROSELAND | Unverified Unverified Unverified Unverified | |
| 25-03-433-008-0000 25-10-310-035-0000 25-15-322-027-0000 25-22-101-008-0000 | 10120 S LAFAYETTE AVE 9424 S BURNSIDE AVE 10059 S MICHIGAN AVE 11038 S EDBROOKE AVE 23 E 111TH PL | Owned by City - | RS-2 RS-3 C1-1 RT-4 B3-2 | 9 ROSELAND 9 ROSELAND 9 ROSELAND 9 ROSELAND 9 ROSELAND | Unverified Unverified Unverified Unverified Unverified | |
| 25-03-433-008-0000 25-10-310-035-0000 25-15-322-027-0000 25-22-101-008-0000 25-22-101-009-0000 | 10120 S LAFAYETTE AVE 9424 S BURNSIDE AVE 10059 S MICHIGAN AVE 11038 S EDBROOKE AVE 23 E 111TH PL 25 E 111TH PL | Owned by City - | RS-2 RS-3 C1-1 RT-4 B3-2 B3-2 | 9 ROSELAND 9 ROSELAND 9 ROSELAND 9 ROSELAND 9 ROSELAND 9 ROSELAND | Unverified Unverified Unverified Unverified Unverified Unverified | |
| 25-03-433-008-0000 25-10-310-035-0000 25-15-322-027-0000 25-22-101-008-0000 25-22-101-009-0000 25-10-324-003-0000 | 10120 S LAFAYETTE AVE 9424 S BURNSIDE AVE 10059 S MICHIGAN AVE 11038 S EDBROOKE AVE 23 E 111TH PL 10207 S MICHIGAN AVE | Owned by City - | RS-2 RS-3 C1-1 RT-4 B3-2 B3-2 C1-1 | 9 ROSELAND | Unverified Unverified Unverified Unverified Unverified Unverified Unverified | |
| 25-03-433-008-0000 25-10-310-035-0000 25-15-322-027-0000 25-22-101-008-0000 25-22-101-009-0000 | 10120 S LAFAYETTE AVE 9424 S BURNSIDE AVE 10059 S MICHIGAN AVE 11038 S EDBROOKE AVE 23 E 111TH PL 25 E 111TH PL | Owned by City - | RS-2 RS-3 C1-1 RT-4 B3-2 B3-2 | 9 ROSELAND 9 ROSELAND 9 ROSELAND 9 ROSELAND 9 ROSELAND 9 ROSELAND | Unverified Unverified Unverified Unverified Unverified Unverified | |
| 25-03-433-008-0000 25-10-310-035-0000 25-15-322-027-0000 25-22-101-008-0000 25-22-101-009-0000 25-10-324-003-0000 | 10120 S LAFAYETTE AVE 9424 S BURNSIDE AVE 10059 S MICHIGAN AVE 11038 S EDBROOKE AVE 23 E 111TH PL 10207 S MICHIGAN AVE | Owned by City - | RS-2 RS-3 C1-1 RT-4 B3-2 B3-2 C1-1 | 9 ROSELAND | Unverified Unverified Unverified Unverified Unverified Unverified Unverified | |
| 25-03-433-008-0000 25-10-310-035-0000 25-15-32-027-0000 25-22-101-008-0000 25-22-101-009-0000 25-10-324-003-0000 25-22-112-030-0000 | 10120 S LAFAYETTE AVE 9424 S BURNSIDE AVE 10059 S MICHIGAN AVE 11038 S EDBROOKE AVE 23 E 111TH PL 25 E 111TH PL 10207 S MICHIGAN AVE 11310 S EDBROOKE AVE | Owned by City - | RS-2 RS-3 C1-1 RT-4 B3-2 B3-2 C1-1 RS-3 | 9 ROSELAND | Unverified Unverified Unverified Unverified Unverified Unverified Unverified Unverified | |
| 25-03-433-008-0000 25-10-310-035-0000 25-15-322-027-0000 25-22-101-008-0000 25-22-101-009-0000 25-10-324-003-0000 25-22-307-025-0000 25-22-307-025-0000 25-22-309-018-0000 | 10120 S LAFAYETTE AVE 9424 S BUNNSIDE AVE 10059 S MICHIGAN AVE 11038 S EDBROOKE AVE 23 E 111TH PL 12207 S MICHIGAN AVE 11310 S EDBROOKE AVE 11510 S EDBROOKE AVE 11524 S MICHIGAN AVE | Owned by City - | RS-2 RS-3 C1-1 RT-4 B3-2 B3-2 C1-1 RS-3 C1-1 | 9 ROSELAND | Unverified | |
| 25-03-433-008-0000 25-10-310-035-0000 25-15-322-027-0000 25-22-101-008-0000 25-22-101-009-0000 25-10-324-003-0000 25-22-112-030-0000 25-22-307-025-0000 25-22-307-025-0000 25-22-312-020-0000 | 10120 S LAFAYETTE AVE 9424 5 BURNSIDE AVE 10059 S MICHIGAN AVE 11038 S EDBROOKE AVE 23 E 111TH PL 10207 S MICHIGAN AVE 11310 S EDBROOKE AVE 11514 5 MICHIGAN AVE 11514 5 MICHIGAN AVE 341 E 116TH ST | Owned by City - | RS-2 RS-3 C1-1 RT-4 B3-2 B3-2 C1-1 RS-3 C1-1 B3-1 RS-3 | 9 ROSELAND 9 WEST PULLMAN 9 WEST PULLMAN 9 WEST PULLMAN | Unverified | |
| 25-03-433-008-0000 25-10-310-035-0000 25-15-322-027-0000 25-22-101-008-0000 25-22-101-009-0000 25-10-324-003-0000 25-22-312-030-0000 25-22-307-025-0000 25-22-309-018-0000 25-22-318-023-0000 25-22-318-023-0000 | 10120 S LAFAYETTE AVE 9424 S BUNNSIDE AVE 10059 S MICHIGAN AVE 11038 S EDBROOKE AVE 23 E 111TH PL 12207 S MICHIGAN AVE 11310 S EDBROOKE AVE 11310 S EDBROOKE AVE 11516 S MICHIGAN AVE 11716 S MICHIGAN AVE 341 E 116TH ST | Owned by City - | RS-2 RS-3 C1-1 RT-4 B3-2 B3-2 C1-1 RS-3 C1-1 B3-1 RS-3 B3-2 | 9 ROSELAND 9 WEST PULLMAN 9 WEST PULLMAN 9 WEST PULLMAN 9 WEST PULLMAN | Unverified | |
| 25-03-433-008-0000 25-10-310-035-00000 25-12-322-027-0000 25-22-101-008-0000 25-22-101-009-0000 25-22-112-030-0000 25-22-312-030-0000 25-22-312-020-0000 25-22-312-020-0000 25-22-318-023-0000 25-22-318-023-0000 25-22-318-021-00000 | 10120 S LAFAYETTE AVE 9424 S BURNSIDE AVE 10059 S MICHIGAN AVE 11038 S EDBROOKE AVE 23 E 111TH PL 10207 S MICHIGAN AVE 11310 S EDBROOKE AVE 11310 S EDBROOKE AVE 11524 S MICHIGAN AVE 11716 S MICHIGAN AVE 341 E 1167H ST 11808 S MICHIGAN AVE 11808 S MICHIGAN AVE | Owned by City - | RS-2 RS-3 C1-1 RT-4 B3-2 B3-2 C1-1 RS-3 C1-1 B3-1 RS-3 B3-2 B3-2 | 9 ROSELAND 9 WEST PULLMAN 9 WEST PULLMAN 9 WEST PULLMAN 9 WEST PULLMAN | Unverified | |
| 25-03-433-008-0000 25-10-310-035-0000 25-12-312-032-0000 25-22-101-008-0000 25-22-101-009-0000 25-22-112-030-0000 25-22-317-025-0000 25-22-307-025-0000 25-22-318-023-0000 25-22-318-023-0000 25-22-318-023-0000 25-22-319-001-0000 25-12-112-029-0000 | 10120 S LAFAYETTE AVE 9424 S BURNSIDE AVE 10059 S MICHIGAN AVE 11038 S EDBROOKE AVE 23 E 111TH PL 10207 S MICHIGAN AVE 11310 S EDBROOKE AVE 11310 S EDBROOKE AVE 11624 S MICHIGAN AVE 11716 S MICHIGAN AVE 341 E 116TH ST 11808 S MICHIGAN AVE 11801 S MICHIGAN AVE 10500 S MICHIGAN AVE | Owned by City - | RS-2 RS-3 C1-1 RT-4 B3-2 B3-2 C1-1 RS-3 C1-1 B3-1 RS-3 B3-2 B3-2 RM-5 | 9 ROSELAND 9 WEST PULLMAN | Unverified | |
| 25-03-433-008-0000 25-10-310-035-0000 25-12-2027-0000 25-22-101-008-0000 25-22-101-009-0000 25-22-112-030-0000 25-22-307-025-0000 25-22-309-018-0000 25-22-318-023-0000 25-22-318-023-0000 25-22-318-023-0000 25-22-319-01-0000 25-14-102-048-0000 | 10120 S LAFAYETTE AVE 9424 S BUNNSIDE AVE 10059 S MICHIGAN AVE 11038 S EDBROOKE AVE 23 E 111TH PL 12207 S MICHIGAN AVE 11310 S EDBROOKE AVE 11310 S EDBROOKE AVE 11516 S MICHIGAN AVE 11716 S MICHIGAN AVE 11716 S MICHIGAN AVE 11808 S MICHIGAN AVE 11801 S MICHIGAN AVE | Owned by City - | RS-2 RS-3 C1-1 RT-4 B3-2 B3-2 C1-1 RS-3 C1-1 B3-1 RS-3 B3-2 B3-2 RM-5 RS-3 | 9 ROSELAND 9 WEST PULLMAN 9 PULLMAN 9 PULLMAN 9 PULLMAN | Unverified | |
| 25-03-433-008-0000 25-10-310-035-0000 25-12-101-008-0000 25-22-101-008-0000 25-22-101-009-0000 25-22-112-030-0000 25-22-312-0000 25-22-312-020-0000 25-22-318-023-0000 25-22-318-023-0000 25-22-319-001-0000 25-14-102-048-0000 25-14-102-048-0000 25-15-121-032-00000 | 10120 S LAFAYETTE AVE 9424 S BURNSIDE AVE 10059 S MICHIGAN AVE 11038 S EDBROOKE AVE 23 E 111TH PL 10207 S MICHIGAN AVE 11310 S EDBROOKE AVE 11310 S EDBROOKE AVE 11310 S EDBROOKE AVE 11624 S MICHIGAN AVE 11716 S MICHIGAN AVE 11808 S MICHIGAN AVE 11808 S MICHIGAN AVE 11801 S MICHIGAN AVE 11801 S MICHIGAN AVE 11801 S MICHIGAN AVE 11803 S MICHIGAN AVE | Owned by City - | RS-2 RS-3 C1-1 RT-4 B3-2 B3-2 C1-1 RS-3 C1-1 B3-1 RS-3 B3-2 B3-2 RM-5 RS-3 | 9 ROSELAND 9 WEST PULLMAN 9 PULLMAN 9 PULLMAN 9 PULLMAN | Unverified | |
| 25-03-433-008-0000 25-10-310-035-0000 25-12-2027-0000 25-22-101-008-0000 25-22-101-009-0000 25-22-112-030-0000 25-22-307-025-0000 25-22-309-018-0000 25-22-318-023-0000 25-22-318-023-0000 25-22-318-023-0000 25-22-319-01-0000 25-14-102-048-0000 | 10120 S LAFAYETTE AVE 9424 S BUNNSIDE AVE 10059 S MICHIGAN AVE 11038 S EDBROOKE AVE 23 E 111TH PL 12207 S MICHIGAN AVE 11310 S EDBROOKE AVE 11310 S EDBROOKE AVE 11516 S MICHIGAN AVE 11716 S MICHIGAN AVE 11716 S MICHIGAN AVE 11808 S MICHIGAN AVE 11801 S MICHIGAN AVE | Owned by City - | RS-2 RS-3 C1-1 RT-4 B3-2 B3-2 C1-1 RS-3 C1-1 B3-1 RS-3 B3-2 B3-2 RM-5 RS-3 | 9 ROSELAND 9 WEST PULLMAN 9 PULLMAN 9 PULLMAN 9 PULLMAN | Unverified | |
| 25-03-433-008-0000 25-10-310-035-0000 25-12-101-008-0000 25-22-101-008-0000 25-22-101-009-0000 25-22-112-030-0000 25-22-312-0000 25-22-312-020-0000 25-22-318-023-0000 25-22-318-023-0000 25-22-319-001-0000 25-14-102-048-0000 25-14-102-048-0000 25-15-121-032-00000 | 10120 S LAFAYETTE AVE 9424 S BURNSIDE AVE 10059 S MICHIGAN AVE 11038 S EDBROOKE AVE 23 E 111TH PL 10207 S MICHIGAN AVE 11310 S EDBROOKE AVE 11310 S EDBROOKE AVE 11310 S EDBROOKE AVE 11624 S MICHIGAN AVE 11716 S MICHIGAN AVE 11808 S MICHIGAN AVE 11808 S MICHIGAN AVE 11801 S MICHIGAN AVE 11801 S MICHIGAN AVE 11801 S MICHIGAN AVE 11803 S MICHIGAN AVE | Owned by City - | RS-2 RS-3 C1-1 RT-4 B3-2 B3-2 C1-1 RS-3 C1-1 B3-1 RS-3 B3-2 B3-2 RM-5 RS-3 | 9 ROSELAND 9 WEST PULLMAN 9 PULLMAN 9 PULLMAN 9 PULLMAN 9 PULLMAN | Unverified | |
| 25-03-433-008-0000 25-10-310-035-0000 25-12-2027-0000 25-22-101-008-0000 25-22-101-009-0000 25-22-112-030-0000 25-22-307-025-0000 25-22-307-025-0000 25-22-318-023-0000 25-22-318-023-0000 25-22-318-023-0000 25-22-318-023-0000 25-14-102-048-0000 25-14-102-048-0000 25-15-512-1032-0000 | 10120 S LAFAYETTE AVE 9424 S BURNISIDE AVE 10059 S MICHIGAN AVE 11038 S EDBROOKE AVE 23 E 111TH PL 10207 S MICHIGAN AVE 11310 S EDBROOKE AVE 11310 S EDBROOKE AVE 11310 S EDBROOKE AVE 11716 S MICHIGAN AVE 11716 S MICHIGAN AVE 11716 S MICHIGAN AVE 11801 S MICHIGAN AVE 10500 S MARYLAND AVE 10500 S MARYLAND AVE 10525 S EDBROOKE AVE 10410 S CORLISS AVE | Owned by City - | RS-2 RS-3 C1-1 RT-4 B3-2 B3-2 C1-1 RS-3 C1-1 B3-1 RS-3 B3-2 B3-2 RM-5 RS-3 RS-3 | 9 ROSELAND 9 WEST PULLMAN 9 PUSELAND 9 PULLMAN 9 PULLMAN 9 PULLMAN 9 PULLMAN 9 ROSELAND 9 ROSELAND | Unverified | |
| 25-03-433-008-0000 25-10-310-035-00000 25-12-101-008-00000 25-22-101-008-00000 25-22-101-009-00000 25-22-112-030-00000 25-22-312-00000000000000000000000000000000 | 10120 S LAFAYETTE AVE 9424 S BURNSIDE AVE 10059 S MICHIGAN AVE 11038 S EDBROOKE AVE 23 E 111TH PL 10207 S MICHIGAN AVE 11310 S EDBROOKE AVE 11310 S EDBROOKE AVE 11310 S EDBROOKE AVE 11524 S MICHIGAN AVE 11716 S MICHIGAN AVE 11624 S MICHIGAN AVE 11808 S MICHIGAN AVE 11801 S MICHIGAN AVE 11801 S MICHIGAN AVE 10500 S MARYLAND AVE 10546 S MARYLAND AVE 10545 S EDBROOKE AVE 10410 S CORLUSS AVE 12255 S COTTAGE GROVE AVE 27 E 119TH ST | Owned by City - | RS-2 RS-3 C1-1 RT-4 B3-2 C1-1 RS-3 C1-1 B3-1 RS-3 B3-2 RM-5 RS-3 RS-3 RS-3 RS-3 RS-3 RS-3 RS-3 | 9 ROSELAND 9 WEST PULLMAN 9 PULLMAN 9 PULLMAN 9 PULLMAN 9 PULLMAN 9 ROSELAND 9 PULLMAN 9 ROSELAND | Unverified | |
| 25-03-433-008-0000 25-10-310-035-0000 25-12-101-008-0000 25-22-101-008-0000 25-22-101-009-0000 25-22-101-009-0000 25-22-307-025-0000 25-22-307-025-0000 25-22-319-001-0000 25-22-319-001-0000 25-22-319-001-0000 25-14-102-029-0000 25-14-102-048-0000 25-15-212-048-0000 25-15-212-048-0000 25-27-200-0110-0000 25-27-200-0110-0000 25-27-200-0110-0000 25-27-100-012-0000 25-27-308-0000 | 10120 S LAFAYETTE AVE 9424 S BUNNSIDE AVE 10059 S MICHIGAN AVE 11038 S EDBROOKE AVE 23 E 111TH PL 12207 S MICHIGAN AVE 11310 S EDBROOKE AVE 11310 S EDBROOKE AVE 11516 S MICHIGAN AVE 11716 S MICHIGAN AVE 11716 S MICHIGAN AVE 11801 S MICHIGAN AVE 11801 S MICHIGAN AVE 11801 S MICHIGAN AVE 11801 S MICHIGAN AVE 10500 S MARYLAND AVE 10540 S MARYLAND AVE 10540 S EDBROOKE AVE 10410 S CORLISS AVE 12256 S COTTAGE GROVE AVE 27 E 119TH ST 124 E 116TH ST | Owned by City | RS-2 RS-3 C1-1 RT-4 B3-2 C1-1 RS-3 C1-1 B3-1 RS-3 B3-2 B3-2 B3-2 RM-5 RS-3 RS-3 M3-3 B3-1 C1-1 | 9 ROSELAND 9 WEST PULLMAN 9 PULLMAN 9 PULLMAN 9 PULLMAN 9 PULLMAN 9 ROSELAND 9 PULLMAN 9 ROSELAND | Unverified | 8/30/2005 - |
| 25-03-433-008-0000 25-10-310-035-0000 25-15-32-027-0000 25-22-101-008-0000 25-22-101-009-0000 25-22-101-009-0000 25-22-307-025-0000 25-22-309-018-0000 25-22-312-020-0000 25-22-318-001-0000 25-22-318-001-0000 25-14-102-029-0000 25-14-102-048-0000 25-15-121-032-0000 25-15-121-032-0000 25-17-100-010-0000 25-27-200-010-0000 25-27-200-010-0000 25-22-318-0010-0000 25-22-318-0010-0000 25-22-318-0010-0000 25-22-318-0010-0000 25-22-318-0010-0000 25-22-318-0010-0000 | 10120 S LAFAYETTE AVE 9424 S BURNSIDE AVE 10059 S MICHIGAN AVE 11038 S EDBROOKE AVE 23 E 111TH PL 12027 S MICHIGAN AVE 11310 S EDBROOKE AVE 11310 S EDBROOKE AVE 11310 S EDBROOKE AVE 11715 S MICHIGAN AVE 11715 S MICHIGAN AVE 11715 S MICHIGAN AVE 11800 S MICHIGAN AVE 11801 S MICHIGAN AVE 110500 S MARYLAND AVE 10546 S MARYLAND AVE 10525 S EDBROOKE AVE 10410 S CORLISS AVE 12256 S COTTAGE GROVE AVE 27 E 119TH ST 241 E 116TH ST | Owned by City | RS-2 RS-3 C1-1 RT-4 B3-2 C1-1 RS-3 C1-1 B3-1 RS-3 B3-2 B3-2 RM-5 RS-3 RS-3 RS-3 RS-3 RS-3 RS-3 RS-3 RS-3 | 9 ROSELAND 9 WEST PULLMAN 9 WEST PULLMAN 9 WEST PULLMAN 9 WEST PULLMAN 9 ULLMAN 9 PULLMAN 9 PULLMAN 9 PULLMAN 9 PULLMAN 9 PULLMAN 9 ROSELAND 9 PULLMAN 9 ROSELAND | Unverified Verified Verified Verified | 8/30/2005 - 6/3/2002 - |
| 25-03-433-008-0000 25-10-310-035-00000 25-12-101-008-00000 25-22-101-008-00000 25-22-101-008-00000 25-22-112-030-00000 25-22-310-002-00000 25-22-310-002-00000 25-22-310-002-00000 25-22-318-002-00000 25-22-318-002-00000 25-12-12-008-00000 25-12-12-008-00000 25-15-121-008-000000 25-15-212-048-00000 25-15-212-048-0000000000000000000000000000000000 | 10120 S LAFAYETTE AVE 9424 S BURNSIDE AVE 10059 S MICHIGAN AVE 11038 S EDBROOKE AVE 23 E 111TH PL 10207 S MICHIGAN AVE 11310 S EDBROOKE AVE 11310 S EDBROOKE AVE 11310 S EDBROOKE AVE 11624 S MICHIGAN AVE 11716 S MICHIGAN AVE 11808 S MICHIGAN AVE 11801 S MICHIGAN AVE 11801 S MICHIGAN AVE 11801 S MICHIGAN AVE 10505 S MARYLAND AVE 10545 S MARYLAND AVE 10410 S CORUSS AVE 10410 S CORUSS AVE 12256 S COTTAGE GROVE AVE 27 E 119TH ST 124 E 116TH ST 201 E 116TH ST 201 E 116TH ST | Owned by City | RS-2 RS-3 C1-1 RT-4 B3-2 C1-1 RS-3 C1-1 B3-1 RS-3 B3-2 RM-5 RS-3 RS-3 RS-3 RS-3 RS-3 RS-3 RS-3 RS-3 | 9 ROSELAND 9 WEST PULLMAN 9 PULLMAN 9 PULLMAN 9 PULLMAN 9 PULLMAN 9 ROSELAND 9 PULLMAN 9 ROSELAND 9 WEST PULLMAN | Unverified Verified Verified Verified Verified | 8/30/2005 - 6/3/2002 - 2/5/2002 - |
| 25-03-433-008-0000 25-10-310-035-0000 25-12-101-008-0000 25-22-101-008-0000 25-22-101-009-0000 25-22-101-009-0000 25-22-307-025-0000 25-22-307-025-0000 25-22-310-009-0000 25-22-310-0000 25-22-310-0000 25-22-310-0000 25-14-102-048-0000 25-14-102-048-0000 25-15-121-048-0000 25-15-212-048-0000 25-27-200-010-0000 25-27-200-010-0000 25-27-200-011-00000 25-27-301-001-00000 25-22-311-001-00000 25-15-15-121-011-00000 25-15-15-121-011-00000 25-15-15-121-011-00000 25-15-15-121-011-00000 25-15-15-121-011-00000 25-15-15-121-011-00000 25-15-15-121-011-00000 25-15-15-121-011-0000000 | 10120 S LAFAYETTE AVE 9424 S BUNNSIDE AVE 10059 S MICHIGAN AVE 11038 S EDBROOKE AVE 23 E 111TH PL 12207 S MICHIGAN AVE 11310 S EDBROOKE AVE 11310 S EDBROOKE AVE 11515 S MICHIGAN AVE 11716 S MICHIGAN AVE 11716 S MICHIGAN AVE 11716 S MICHIGAN AVE 11801 S MICHIGAN AVE 11901 S MICHIGAN AVE 10500 S MARYLAND AVE 10546 S MARYLAND AVE 10546 S COTTAGE GROVE AVE 127 E 119TH ST 124 E 116TH ST 1016 S EDBROOKE AVE 9309 S EVANS AVE | Owned by City | RS-2 RS-3 C1-1 RT-4 B3-2 C1-1 RS-3 C1-1 B3-1 RS-3 B3-2 B3-2 RM-5 RS-3 RS-3 RS-3 RS-3 RS-3 RS-3 RS-3 RS-3 | 9 ROSELAND 9 WEST PULLMAN 9 PULLMAN 9 PULLMAN 9 PULLMAN 9 PULLMAN 9 ROSELAND 9 PULLMAN 9 RUST PULLMAN 9 ROSELAND 9 PULLMAN 9 RUST PULLMAN 9 ROSELAND 9 WEST PULLMAN | Unverified Verified Verified Verified Verified Verified | 8/30/2005 - 6/3/2002 - 2/5/2002 - 1/12/1995 - |
| 25-03-433-008-0000 25-10-310-035-0000 25-12-101-008-0000 25-22-101-008-0000 25-22-101-009-0000 25-22-312-0000 25-22-312-0000 25-22-312-0000 25-22-312-0000 25-22-312-0000 25-22-312-00000 25-22-312-00000 25-12-110-0000 25-11-102-00000 25-15-121-032-0000 25-15-121-032-0000 25-15-121-032-0000 25-15-121-032-0000 25-15-322-018-0000 25-15-322-018-0000 25-22-311-001-0000 25-22-311-001-0000 25-22-311-001-0000 25-22-311-001-0000 25-22-311-001-0000 25-22-311-001-0000 25-22-311-001-0000 25-23-311-001-0000 25-23-311-001-0000 25-33-342-002-0000 25-33-342-002-0000 25-33-342-002-0000 | 10120 S LAFAYETTE AVE 9424 S BURNISIDE AVE 10059 S MICHIGAN AVE 11038 S EDBROOKE AVE 23 E 111TH PL 12027 S MICHIGAN AVE 11310 S EDBROOKE AVE 11310 S EDBROOKE AVE 11310 S EDBROOKE AVE 11716 S MICHIGAN AVE 11716 S MICHIGAN AVE 11801 S MICHIGAN AVE 112050 S MARYLAND AVE 10546 S MARYLAND AVE 10546 S CORLISS AVE 10540 S CORLISS AVE 12256 S COTTAGE GROVE AVE 27 E 119TH ST 124 E 116TH ST 1016 S EDBROOKE AVE 10309 S EVANS AVE 12544 S VALLACE ST | Owned by City | RS-2 RS-3 C1-1 RT-4 B3-2 C1-1 RS-3 G1-1 B3-1 RS-3 RS-3 RS-3 RS-3 RS-3 RS-3 RS-3 RS-3 | 9 ROSELAND 9 WEST PULLMAN 9 WEST PULLMAN 9 WEST PULLMAN 9 WEST PULLMAN 9 ROSELAND 9 PULLMAN 9 ROSELAND 9 ROSELAND 9 WEST PULLMAN 9 ROSELAND 9 CHATHAM 9 ROSELAND | Unverified Verified Verified Verified Verified Verified Verified Verified Verified | 8/30/2005 - 6/3/2002 - 2/5/2002 - |
| 25-03-433-008-0000 25-10-310-035-0000 25-12-101-008-0000 25-22-101-008-0000 25-22-101-009-0000 25-22-101-009-0000 25-22-307-025-0000 25-22-307-025-0000 25-22-310-009-0000 25-22-310-0000 25-22-310-0000 25-22-310-0000 25-14-102-048-0000 25-14-102-048-0000 25-15-121-048-0000 25-15-212-048-0000 25-27-200-010-0000 25-27-200-010-0000 25-27-200-011-00000 25-27-301-001-00000 25-22-311-001-00000 25-15-15-121-011-00000 25-15-15-121-011-00000 25-15-15-121-011-00000 25-15-15-121-011-00000 25-15-15-121-011-00000 25-15-15-121-011-00000 25-15-15-121-011-00000 25-15-15-121-011-0000000 | 10120 S LAFAYETTE AVE 9424 S BURNSIDE AVE 10059 S MICHIGAN AVE 11038 S EDBROOKE AVE 23 E 111TH PL 10207 S MICHIGAN AVE 11310 S EDBROOKE AVE 11310 S EDBROOKE AVE 11310 S EDBROOKE AVE 11624 S MICHIGAN AVE 11716 S MICHIGAN AVE 11808 S MICHIGAN AVE 11801 S MICHIGAN AVE 11801 S MICHIGAN AVE 11801 S MICHIGAN AVE 10500 S MARYLAND AVE 10540 S MARYLAND AVE 10540 S EDBROOKE AVE 10410 S CORLUSS AVE 12256 S COTTAGE GROVE AVE 27 E 119TH ST 124 E 116TH ST 11016 S EDBROOKE AVE 9309 S EVANS AVE 12544 S WALLACE ST 128 E 116TH ST | Owned by City | RS-2 RS-3 C1-1 RT-4 B3-2 C1-1 RS-3 C1-1 B3-1 RS-3 B3-2 B3-2 RM-5 RS-3 RS-3 RS-3 RS-3 RS-3 RS-3 RS-3 RS-3 | 9 ROSELAND 9 WEST PULLMAN 9 PULLMAN 9 PULLMAN 9 PULLMAN 9 PULLMAN 9 ROSELAND 9 PULLMAN 9 RUST PULLMAN 9 ROSELAND 9 PULLMAN 9 RUST PULLMAN 9 ROSELAND 9 WEST PULLMAN | Unverified Verified | 8/30/2005 - 6/3/2002 - 2/5/2002 - 1/12/1995 - |
| 25-03-433-008-0000 25-10-310-035-0000 25-12-101-008-0000 25-22-101-008-0000 25-22-101-009-0000 25-22-312-0000 25-22-312-0000 25-22-312-0000 25-22-312-0000 25-22-312-0000 25-22-312-00000 25-22-312-00000 25-12-110-0000 25-11-102-00000 25-15-121-032-0000 25-15-121-032-0000 25-15-121-032-0000 25-15-121-032-0000 25-15-322-018-0000 25-15-322-018-0000 25-22-311-001-0000 25-22-311-001-0000 25-22-311-001-0000 25-22-311-001-0000 25-22-311-001-0000 25-22-311-001-0000 25-22-311-001-0000 25-23-311-001-0000 25-23-311-001-0000 25-33-342-002-0000 25-33-342-002-0000 25-33-342-002-0000 | 10120 S LAFAYETTE AVE 9424 S BURNISIDE AVE 10059 S MICHIGAN AVE 11038 S EDBROOKE AVE 23 E 111TH PL 12027 S MICHIGAN AVE 11310 S EDBROOKE AVE 11310 S EDBROOKE AVE 11310 S EDBROOKE AVE 11716 S MICHIGAN AVE 11716 S MICHIGAN AVE 11801 S MICHIGAN AVE 112050 S MARYLAND AVE 10546 S MARYLAND AVE 10546 S CORLISS AVE 10540 S CORLISS AVE 12256 S COTTAGE GROVE AVE 27 E 119TH ST 124 E 116TH ST 1016 S EDBROOKE AVE 10309 S EVANS AVE 12544 S VALLACE ST | Owned by City | RS-2 RS-3 C1-1 RT-4 B3-2 C1-1 RS-3 G1-1 B3-1 RS-3 RS-3 RS-3 RS-3 RS-3 RS-3 RS-3 RS-3 | 9 ROSELAND 9 WEST PULLMAN 9 WEST PULLMAN 9 WEST PULLMAN 9 WEST PULLMAN 9 ROSELAND 9 PULLMAN 9 ROSELAND 9 ROSELAND 9 WEST PULLMAN 9 ROSELAND 9 CHATHAM 9 ROSELAND | Unverified Verified Verified Verified Verified Verified Verified Verified Verified | 8/30/2005 - 6/3/2002 - 2/5/2002 - 1/12/1995 - |
| 25-03-433-008-0000 25-10-310-035-00000 25-12-101-008-00000 25-22-101-008-00000 25-22-101-008-00000 25-22-112-030-00000 25-22-312-030-00000 25-22-312-030-00000 25-22-312-030-00000 25-22-318-023-00000 25-22-318-001-00000 25-14-102-048-00000 25-15-121-032-00000 25-15-212-048-00000 25-15-212-048-00000 25-27-100-012-00000 25-27-100-012-00000 25-27-100-012-00000 25-27-100-012-0000000000000000000000000000 | 10120 S LAFAYETTE AVE 9424 S BURNSIDE AVE 10059 S MICHIGAN AVE 11038 S EDBROOKE AVE 23 E 111TH PL 10207 S MICHIGAN AVE 11310 S EDBROOKE AVE 11310 S EDBROOKE AVE 11310 S EDBROOKE AVE 11624 S MICHIGAN AVE 11716 S MICHIGAN AVE 11808 S MICHIGAN AVE 11801 S MICHIGAN AVE 11801 S MICHIGAN AVE 11801 S MICHIGAN AVE 10500 S MARYLAND AVE 10540 S MARYLAND AVE 10540 S EDBROOKE AVE 10410 S CORLUSS AVE 12256 S COTTAGE GROVE AVE 27 E 119TH ST 124 E 116TH ST 11016 S EDBROOKE AVE 9309 S EVANS AVE 12544 S WALLACE ST 128 E 116TH ST | Owned by City | RS-2 RS-3 C1-1 RT-4 B3-2 C1-1 RS-3 C1-1 B3-1 RS-3 RS-3 RS-3 RS-3 RS-3 RS-3 RS-3 RS-3 | 9 ROSELAND 9 WEST PULLMAN 9 PULLMAN 9 PULLMAN 9 PULLMAN 9 PULLMAN 9 ROSELAND 9 PULLMAN 9 ROSELAND 9 WEST PULLMAN 9 ROSELAND 9 CHATHAM 9 ROSELAND 9 CHATHAM 9 ROSELAND | Unverified Verified | 8/30/2005 - - 6/3/2002 - 2/5/2002 - 1/12/1995 - 12/3/2018 - |
| 25-03-433-008-0000 25-10-310-035-0000 25-12-101-008-0000 25-22-101-008-0000 25-22-101-009-0000 25-22-312-0000 25-22-312-0000 25-22-312-0000 25-22-312-0000 25-22-312-0000 25-22-312-00000 25-12-102-0000 25-12-112-00000 25-13-112-00000 25-15-112-032-0000 25-15-112-032-0000 25-15-112-032-0000 25-15-112-032-0000 25-15-112-032-0000 25-15-112-032-0000 25-15-112-032-0000 25-22-314-001-0000 25-22-314-001-0000 25-22-314-001-0000 25-22-314-001-0000 25-22-314-001-0000 25-22-314-001-0000 25-22-314-001-0000 25-22-314-001-0000 25-22-314-001-0000 25-22-314-001-0000 25-22-314-001-0000 25-22-314-001-0000 25-22-314-001-0000 25-22-314-001-0000 25-22-314-001-0000 25-22-314-001-0000 25-22-314-001-0000 25-22-314-001-0000 25-22-314-001-0000 25-22-314-001-0000 25-22-314-001-0000 25-21-115-001-0000 | 10120 S LAFAYETTE AVE 9424 S BURNSIDE AVE 10059 S MICHIGAN AVE 11038 S EDBROOKE AVE 23 E 111TH PL 12027 S MICHIGAN AVE 11310 S EDBROOKE AVE 11310 S EDBROOKE AVE 11310 S EDBROOKE AVE 11514 S MICHIGAN AVE 11716 S MICHIGAN AVE 11716 S MICHIGAN AVE 11808 S MICHIGAN AVE 11801 S MICHIGAN AVE 110500 S MARYLAND AVE 10546 S MARYLAND AVE 10546 S EDBROOKE AVE 10410 S CORLISS AVE 12256 S COTTAGE GROVE AVE 27 E 119TH ST 124 E 116TH ST 1201 E 116TH ST 1216 E EDBROOKE AVE 12544 S WALLACE ST 128 E 116TH ST 12264 S EDBROOKE AVE | Owned by City | RS-2 RS-3 C1-1 RT-4 B3-2 C1-1 RS-3 G1-1 B3-1 RS-3 B3-2 RS-3 RS-3 RS-3 RS-3 RS-3 RS-3 RS-3 RS-3 | 9 ROSELAND 9 WEST PULLMAN 9 PULLMAN 9 PULLMAN 9 PULLMAN 9 ROSELAND 9 PULLMAN 9 ROSELAND 9 ROSELAND 9 WEST PULLMAN | Unverified Verified Verified Verified Verified Unverified Unverified Unverified Unverified Unverified Unverified Unverified Unverified Unverified | 8/30/2005 - - 6/3/2002 - 2/5/2002 - 1/12/1995 - 12/3/2018 - |
| 25-03-433-008-0000 25-10-310-035-00000 25-12-101-008-00000 25-22-101-008-00000 25-22-101-008-00000 25-22-112-030-00000 25-22-312-00000000000000000000000000000000 | 10120 S LAFAYETTE AVE 9424 S BURNSIDE AVE 10059 S MICHIGAN AVE 11038 S EDBROOKE AVE 23 E 111TH PL 10207 S MICHIGAN AVE 11310 S EDBROOKE AVE 11310 S EDBROOKE AVE 11310 S EDBROOKE AVE 11624 S MICHIGAN AVE 11716 S MICHIGAN AVE 11801 S MICHIGAN AVE 11801 S MICHIGAN AVE 11801 S MICHIGAN AVE 11801 S MICHIGAN AVE 10505 S MARYLAND AVE 10545 S MARYLAND AVE 10545 S MARYLAND AVE 10415 S EDBROOKE AVE 10410 S CORLUSS AVE 12256 S COTTAGE GROVE AVE 27 E 119TH ST 124 E 116TH ST 11016 S EDBROOKE AVE 9309 S EVANS AVE 12544 S WALLACE ST 128 E 116TH ST 12048 S EDBROOKE AVE 10507 S STATE ST 13017 S EBBROOKE AVE | Owned by City | RS-2 RS-3 C1-1 RT-4 B3-2 C1-1 RS-3 C1-1 RS-3 B3-2 RM-5 RS-3 RS-3 RS-3 RS-3 RS-3 RS-3 RS-3 RS-3 | 9 ROSELAND 9 WEST PULLMAN 9 PULLMAN 9 PULLMAN 9 PULLMAN 9 PULLMAN 9 ROSELAND 9 PULLMAN 9 ROSELAND 9 WEST PULLMAN | Unverified | 8/30/2005 - - 6/3/2002 - 2/5/2002 - 1/12/1995 - 12/3/2018 - |
| 25-03-433-008-0000 25-10-310-035-0000 25-12-101-008-0000 25-22-101-008-0000 25-22-101-009-0000 25-22-101-009-0000 25-22-307-025-0000 25-22-307-025-0000 25-22-318-021-0000 25-22-318-021-0000 25-22-318-021-0000 25-14-102-048-0000 25-14-102-048-0000 25-15-212-048-0000 25-15-212-048-0000 25-27-200-010-0000 25-27-100-010-0000 25-27-100-012-0000 25-23-310-0000 25-23-310-01-0000 25-23-310-01-0000 25-23-310-01-0000 25-23-310-01-0000 25-23-310-01-0000 25-23-310-01-0000 25-23-310-01-0000 25-23-310-01-0000 25-23-310-01-0000 25-23-310-01-0000 25-23-310-01-0000 25-23-310-01-0000 25-23-310-01-0000 25-23-310-01-0000 25-23-310-01-0000 25-23-310-01-0000 25-23-310-01-0000 | 10120 S LAFAYETTE AVE 9424 S BUNNSIDE AVE 10039 S MICHIGAN AVE 11038 S EDBROOKE AVE 23 E 111TH PL 12207 S MICHIGAN AVE 11310 S EDBROOKE AVE 11310 S EDBROOKE AVE 11310 S EDBROOKE AVE 11716 S MICHIGAN AVE 11716 S MICHIGAN AVE 11716 S MICHIGAN AVE 11801 S MICHIGAN AVE 10500 S MARYLAND AVE 10504 S MARYLAND AVE 10516 S EDBROOKE AVE 10410 S CORUSS AVE 12256 S COTTAGE GROVE AVE 27 E 119TH ST 201 E 116TH ST 201 E 10TH ST 20 | Owned by City | RS-2 RS-3 C1-1 RT-4 B3-2 C1-1 RS-3 G1-1 RS-3 B3-2 B3-2 RM-5 RS-3 RS-3 RS-3 RS-3 RS-3 RS-3 RS-3 RS-3 | 9 ROSELAND 9 WEST PULLMAN 9 WEST PULLMAN 9 WEST PULLMAN 9 WEST PULLMAN 9 PULLMAN 9 PULLMAN 9 PULLMAN 9 PULLMAN 9 ROSELAND 9 PULLMAN 9 RIVERDALE 9 WEST PULLMAN | Unverified Verified Verified Verified Verified Verified Verified Unverified | 8/30/2005 - - 6/3/2002 - 2/5/2002 - 1/12/1995 - 12/3/2018 - |
| 25-03-433-008-0000 25-10-310-035-0000 25-12-101-008-0000 25-22-101-008-0000 25-22-101-009-0000 25-22-112-030-0000 25-22-312-020-0000 25-22-312-020-0000 25-22-318-023-0000 25-22-318-023-0000 25-22-318-003-0000 25-13-100000 25-15-121-032-0000 25-15-121-032-0000 25-15-121-032-0000 25-15-121-032-0000 25-15-121-032-0000 25-15-121-032-0000 25-27-200-010-0000 25-27-200-010-0000 25-27-200-010-0000 25-27-200-010-0000 25-27-200-010-0000 25-27-100-010-0000 25-27-100-010-0000 25-27-118-010-0000 25-27-118-010-0000 25-28-319-080-0000 25-28-319-080-0000 25-27-115-017-0000 25-34-310-6019-0000 25-34-3106-019-00000 25-34-309-008-00000 25-34-309-008-00000 | 10120 S LAFAYETTE AVE 9424 S BURNSIDE AVE 10059 S MICHIGAN AVE 11038 S EDBROOKE AVE 23 E 111TH PL 12027 S MICHIGAN AVE 11310 S EDBROOKE AVE 11310 S EDBROOKE AVE 11310 S EDBROOKE AVE 11524 S MICHIGAN AVE 11716 S MICHIGAN AVE 11716 S MICHIGAN AVE 11808 S MICHIGAN AVE 11801 S MICHIGAN AVE 110500 S MARYLAND AVE 10540 S EDBROOKE AVE 10410 S CORLISS AVE 12256 S COTTAGE GROVE AVE 27 E 119TH ST 124 E 116TH ST 1201 E 116TH ST 1216 E 116TH ST 1201 E 116TH ST 1201 E 116TH ST 1201 E 116TH ST 12048 S EDBROOKE AVE 12543 S WALLACE ST 128 E 116TH ST 12048 S EDBROOKE AVE 10507 S STATE ST 13017 S EBERHART AVE 13551 S FOREST AVE 13551 S FOREST AVE | Owned by City | RS-2 RS-3 C1-1 RT-4 B3-2 C1-1 RS-3 G1-1 B3-1 RS-3 B3-2 RS-3 RS-3 RS-3 RS-3 RS-3 RS-3 RS-3 RS-3 | 9 ROSELAND 9 WEST PULLMAN 9 PULLMAN 9 PULLMAN 9 PULLMAN 9 PULLMAN 9 ROSELAND 9 PULLMAN 9 ROSELAND 9 WEST PULLMAN 9 ROSELAND 9 RIVERDALE 9 RIVERDALE | Unverified Verified Verified Verified Unverified | 8/30/2005 - - 6/3/2002 - 2/5/2002 - 1/12/1995 - 12/3/2018 - |
| 25-03-433-008-000 25-10-310-035-0000 25-10-310-035-0000 25-22-101-008-0000 25-22-101-008-0000 25-22-101-008-0000 25-22-112-030-0000 25-22-112-030-0000 25-22-312-020-0000 25-22-318-022-0000 25-22-318-021-0000 25-14-102-048-0000 25-14-102-048-0000 25-15-212-048-0000 25-15-212-048-0000 25-22-318-001-0000 25-22-318-001-0000 25-22-318-001-0000 25-22-318-001-0000 25-22-318-001-0000 25-22-318-001-0000 25-22-318-001-0000 25-22-318-001-0000 25-22-318-001-0000 25-22-318-001-0000 25-22-318-001-0000 25-23-318-001-0000 25-23-318-001-0000 25-23-318-001-0000 25-34-319-0000 25-34-319-0000 25-34-319-0000 25-34-319-0000 25-34-319-0000 25-34-319-00000 25-34-319-00000 25-34-319-00000 25-34-319-00000 25-34-319-00000 25-34-319-000000 25-34-319-000000 25-34-319-000000 25-34-319-0000000 | 10120 S LAFAYETTE AVE 9424 S BURNSIDE AVE 10059 S MICHIGAN AVE 11038 S EDBROOKE AVE 23 E 111TH PL 10207 S MICHIGAN AVE 11310 S EDBROOKE AVE 11310 S EDBROOKE AVE 11310 S EDBROOKE AVE 11304 S MICHIGAN AVE 11716 S MICHIGAN AVE 11808 S MICHIGAN AVE 11801 S MICHIGAN AVE 11800 S MARYLAND AVE 10500 S MARYLAND AVE 10540 S MARYLAND AVE 10540 S EDBROOKE AVE 10410 S CORLISS AVE 12256 S COTTAGE GROVE AVE 27 E 119TH ST 124 E 116TH ST 1201 E 116TH ST 11016 S EDBROOKE AVE 9309 S EVANS AVE 12544 S WALLACE ST 128 E 116TH ST 12048 S EDBROOKE AVE 10507 S STATE ST 13017 S EBERHART AVE 13551 S FOREST AVE 3356 E 136TH ST 11917 S MICHIGAN AVE | Owned by City | RS-2 RS-3 C1-1 RT-4 B3-2 C1-1 RS-3 B3-1 RS-3 RS-3 RS-3 RS-3 RS-3 RS-3 RS-3 RS-3 | 9 ROSELAND 9 WEST PULLMAN 9 PULLMAN 9 PULLMAN 9 PULLMAN 9 ROSELAND 9 PULLMAN 9 ROSELAND 9 PULLMAN 9 WEST PULLMAN 9 ROSELAND 9 RIVERDALE 9 RIVERDALE 9 RIVERDALE | Unverified | 8/30/2005 - - 6/3/2002 - 2/5/2002 - 1/12/1995 - 12/3/2018 - |
| 25-03-433-008-000 25-10-310-035-0000 25-12-101-008-0000 25-22-101-008-0000 25-22-101-009-0000 25-22-101-009-0000 25-22-307-025-0000 25-22-307-025-0000 25-22-318-021-0000 25-22-318-021-0000 25-22-318-021-0000 25-14-102-048-0000 25-14-102-048-0000 25-15-121-048-0000 25-15-212-048-0000 25-23-310-0000 25-15-118-001-0000 25-23-10-0000 25-23-10-0000 25-23-10-0000 25-23-10-0000 25-23-10-00000 25-23-10-00000 25-23-10-00000 25-23-304-029-0000 25-23-304-029-0000 25-23-305-03-03-03-03-03-03-03-03-03-03-03-03-03- | 10120 S LAFAYETTE AVE 9424 S BURNSIDE AVE 10039 S MICHIGAN AVE 11038 S EDBROOKE AVE 23 E 111TH PL 12027 S MICHIGAN AVE 11310 S EDBROOKE AVE 11310 S EDBROOKE AVE 11310 S EDBROOKE AVE 11716 S MICHIGAN AVE 11716 S MICHIGAN AVE 11716 S MICHIGAN AVE 11808 S MICHIGAN AVE 11801 S MICHIGAN AVE 11801 S MICHIGAN AVE 11801 S MICHIGAN AVE 11801 S MICHIGAN AVE 10500 S MARYLAND AVE 10500 S MARYLAND AVE 10504 S MARYLAND AVE 10510 S EDBROOKE AVE 10410 S CORUSS AVE 12256 S COTTAGE GROVE AVE 27 E 119TH ST 1016 S EDBROOKE AVE 10309 S EVANS AVE 12544 S WALLACE ST 128 E 116TH ST 12048 S EDBROOKE AVE 10507 S STATE ST 13017 S EBERHART AVE 13361 S FOREST AVE 13361 S FOREST AVE 13361 S MICHIGAN AVE 11913 S MICHIGAN AVE | Owned by City | RS-2 RS-3 C1-1 RT-4 B3-2 C1-1 RS-3 G1-1 RS-3 B3-2 B3-2 RM-5 RS-3 RS-3 RS-3 RS-3 RS-3 RS-3 RS-3 RS-3 | 9 ROSELAND 9 WEST PULLMAN 9 WEST PULLMAN 9 WEST PULLMAN 9 WEST PULLMAN 9 PULLMAN 9 PULLMAN 9 PULLMAN 9 PULLMAN 9 ROSELAND 9 PULLMAN 9 RIVERDALE 9 WEST PULLMAN | Unverified Verified Verified Verified Verified Verified Verified Unverified | 8/30/2005 - - 6/3/2002 - 2/5/2002 - 1/12/1995 - 12/3/2018 - |
| 25-03-433-008-000 25-10-310-035-0000 25-10-310-035-0000 25-22-101-008-0000 25-22-101-008-0000 25-22-101-008-0000 25-22-112-030-0000 25-22-112-030-0000 25-22-312-020-0000 25-22-318-022-0000 25-22-318-021-0000 25-14-102-048-0000 25-14-102-048-0000 25-15-212-048-0000 25-15-212-048-0000 25-22-318-001-0000 25-22-318-001-0000 25-22-318-001-0000 25-22-318-001-0000 25-22-318-001-0000 25-22-318-001-0000 25-22-318-001-0000 25-22-318-001-0000 25-22-318-001-0000 25-22-318-001-0000 25-22-318-001-0000 25-23-318-001-0000 25-23-318-001-0000 25-23-318-001-0000 25-34-319-0000 25-34-319-0000 25-34-319-0000 25-34-319-0000 25-34-319-0000 25-34-319-00000 25-34-319-00000 25-34-319-00000 25-34-319-00000 25-34-319-00000 25-34-319-000000 25-34-319-000000 25-34-319-000000 25-34-319-0000000 | 10120 S LAFAYETTE AVE 9424 S BURNSIDE AVE 10059 S MICHIGAN AVE 11038 S EDBROOKE AVE 23 E 111TH PL 10207 S MICHIGAN AVE 11310 S EDBROOKE AVE 11310 S EDBROOKE AVE 11310 S EDBROOKE AVE 11304 S MICHIGAN AVE 11716 S MICHIGAN AVE 11808 S MICHIGAN AVE 11801 S MICHIGAN AVE 11800 S MARYLAND AVE 10500 S MARYLAND AVE 10540 S MARYLAND AVE 10540 S EDBROOKE AVE 10410 S CORLISS AVE 12256 S COTTAGE GROVE AVE 27 E 119TH ST 124 E 116TH ST 1201 E 116TH ST 11016 S EDBROOKE AVE 9309 S EVANS AVE 12544 S WALLACE ST 128 E 116TH ST 12048 S EDBROOKE AVE 10507 S STATE ST 13017 S EBERHART AVE 13551 S FOREST AVE 3356 E 136TH ST 11917 S MICHIGAN AVE | Owned by City | RS-2 RS-3 C1-1 RT-4 B3-2 C1-1 RS-3 B3-1 RS-3 RS-3 RS-3 RS-3 RS-3 RS-3 RS-3 RS-3 | 9 ROSELAND 9 WEST PULLMAN 9 PULLMAN 9 PULLMAN 9 PULLMAN 9 ROSELAND 9 PULLMAN 9 ROSELAND 9 PULLMAN 9 WEST PULLMAN 9 ROSELAND 9 RIVERDALE 9 RIVERDALE 9 RIVERDALE | Unverified | 8/30/2005 - - 6/3/2002 - 2/5/2002 - 1/12/1995 - 12/3/2018 - |
| 25-03-433-008-000 25-10-310-035-0000 25-12-101-008-0000 25-22-101-008-0000 25-22-101-009-0000 25-22-101-009-0000 25-22-307-025-0000 25-22-307-025-0000 25-22-318-021-0000 25-22-318-021-0000 25-22-318-021-0000 25-14-102-048-0000 25-14-102-048-0000 25-15-121-048-0000 25-15-212-048-0000 25-23-310-0000 25-15-118-001-0000 25-23-10-0000 25-23-10-0000 25-23-10-0000 25-23-10-0000 25-23-10-00000 25-23-10-00000 25-23-10-00000 25-23-304-029-0000 25-23-304-029-0000 25-23-305-03-03-03-03-03-03-03-03-03-03-03-03-03- | 10120 S LAFAYETTE AVE 9424 S BURNSIDE AVE 10039 S MICHIGAN AVE 11038 S EDBROOKE AVE 23 E 111TH PL 12027 S MICHIGAN AVE 11310 S EDBROOKE AVE 11310 S EDBROOKE AVE 11310 S EDBROOKE AVE 11716 S MICHIGAN AVE 11716 S MICHIGAN AVE 11716 S MICHIGAN AVE 11808 S MICHIGAN AVE 11801 S MICHIGAN AVE 11801 S MICHIGAN AVE 11801 S MICHIGAN AVE 11801 S MICHIGAN AVE 10500 S MARYLAND AVE 10500 S MARYLAND AVE 10504 S MARYLAND AVE 10510 S EDBROOKE AVE 10410 S CORUSS AVE 12256 S COTTAGE GROVE AVE 27 E 119TH ST 1016 S EDBROOKE AVE 10309 S EVANS AVE 12544 S WALLACE ST 128 E 116TH ST 12048 S EDBROOKE AVE 10507 S STATE ST 13017 S EBERHART AVE 13361 S FOREST AVE 13361 S FOREST AVE 13361 S MICHIGAN AVE 11913 S MICHIGAN AVE | Owned by City | RS-2 RS-3 C1-1 RT-4 B3-2 C1-1 RS-3 G1-1 RS-3 B3-2 B3-2 RM-5 RS-3 RS-3 RS-3 RS-3 RS-3 RS-3 RS-3 RS-3 | 9 ROSELAND 9 WEST PULLMAN 9 WEST PULLMAN 9 WEST PULLMAN 9 WEST PULLMAN 9 PULLMAN 9 PULLMAN 9 PULLMAN 9 PULLMAN 9 ROSELAND 9 PULLMAN 9 RIVERDALE 9 WEST PULLMAN | Unverified Verified Verified Verified Verified Verified Verified Unverified | 8/30/2005 - - 6/3/2002 - 2/5/2002 - 1/12/1995 - 12/3/2018 - |
| 25-03-433-008-0000 25-10-310-035-0000 25-12-101-008-0000 25-22-101-008-0000 25-22-101-009-0000 25-22-112-030-0000 25-22-112-030-0000 25-22-312-020-0000 25-22-318-023-0000 25-22-318-023-0000 25-22-318-023-0000 25-13-100000 25-13-112-029-0000 25-15-121-032-0000 25-15-121-032-0000 25-15-121-032-0000 25-15-121-032-0000 25-15-121-032-0000 25-15-121-032-0000 25-27-200-010-0000 25-27-200-010-0000 25-27-310-010-0000 25-23-319-080-0000 25-23-319-080-0000 25-23-319-080-0000 25-23-319-080-0000 25-27-115-017-0000 25-34-309-008-0000 25-34-309-008-0000 25-34-309-008-0000 25-34-309-008-0000 25-34-309-008-0000 25-34-309-010-0000 25-34-309-010-0000 25-34-309-010-0000 25-27-101-009-0000 25-27-101-009-0000 25-27-101-009-0000 25-27-101-009-0000 25-27-101-009-0000 25-27-101-0000000 25-27-101-0000000 | 10120 S LAFAYETTE AVE 9424 S BURNISIDE AVE 10059 S MICHIGAN AVE 11038 S EDBROOKE AVE 23 E 111TH PL 12027 S MICHIGAN AVE 11310 S EDBROOKE AVE 11310 S EDBROOKE AVE 11310 S EDBROOKE AVE 11310 S MICHIGAN AVE 11716 S MICHIGAN AVE 11716 S MICHIGAN AVE 11808 S MICHIGAN AVE 11801 S CORLISS AVE 10540 S EDBROOKE AVE 10410 S CORLISS AVE 12256 S COTTAGE GROVE AVE 27 E 119TH ST 124 E 116TH ST 1201 E 116TH ST 1204 S EDBROOKE AVE 12543 S WALLACE ST 128 E 116TH ST 1291 S TATE ST 13017 S EBERHART AVE 13551 S FOREST AVE 13551 S FOREST AVE 1361 S MICHIGAN AVE 11919 S MICHIGAN AVE 11915 S MICHIGAN AVE | Owned by City | RS-2 RS-3 C1-1 RT-4 B3-2 C1-1 RS-3 G1-1 B3-1 RS-3 B3-2 RS-3 RS-3 RS-3 RS-3 RS-3 RS-3 RS-3 RS-3 | 9 ROSELAND 9 WEST PULLMAN 9 PULLMAN 9 PULLMAN 9 PULLMAN 9 PULLMAN 9 ROSELAND 9 PULLMAN 9 ROSELAND 9 PULLMAN 9 WEST PULLMAN 9 ROSELAND 9 RIVERDALE 9 RIVERDALE 9 RIVERDALE 9 RIVERDALE 9 RIVERDALE | Unverified Verified Verified Verified Unverified | 8/30/2005 - - 6/3/2002 - 2/5/2002 - 1/12/1995 - 12/3/2018 - |
| 25-03-433-008-0000 25-10-310-035-0000 25-12-101-008-0000 25-22-101-009-0000 25-22-101-009-0000 25-22-112-030-0000 25-22-112-030-0000 25-22-312-0010000 25-22-312-020-0000 25-22-312-020-0000 25-22-312-020-0000 25-12-312-020-0000 25-13-102-03000 25-13-102-03000 25-13-1001-0000 25-13-121-032-0000 25-13-121-032-0000 25-13-121-032-0000 25-13-121-032-0000 25-13-130-0000 25-13-130-0000 25-13-130-0000 25-13-130-0000 25-13-130-0000 25-13-130-0000 25-13-130-0000 25-13-130-0000 25-13-130-0000 25-13-130-0000 25-13-130-0000 25-13-130-0000 25-13-130-0000 25-13-130-0000 25-13-130-00000 25-13-130-00000 25-13-130-00000 25-13-130-00000 25-13-130-00000 25-13-130-000000 25-13-130-00000000 25-13-130-0000000000000000000000000000000 | 10120 S LAFAYETTE AVE 9424 S BURNSIDE AVE 10039 S MICHIGAN AVE 11038 S EDBROOKE AVE 23 E 111TH PL 12027 S MICHIGAN AVE 11310 S EDBROOKE AVE 11310 S EDBROOKE AVE 11310 S EDBROOKE AVE 11310 S EDBROOKE AVE 11310 S MICHIGAN AVE 11716 S MICHIGAN AVE 11716 S MICHIGAN AVE 11808 S MICHIGAN AVE 11801 S MICHIGAN AVE 11801 S MICHIGAN AVE 11801 S MICHIGAN AVE 10500 S MARYLAND AVE 10504 S MARYLAND AVE 10516 S EDBROOKE AVE 10410 S CORUSS AVE 12256 S COTTAGE GROVE AVE 27 E 119TH ST 1016 S EDBROOKE AVE 10309 S EVANS AVE 12544 S WALLACE ST 128 E 116TH ST 12048 S EDBROOKE AVE 10507 S STATE ST 13017 S EBERHART AVE 13361 S EDBROOKE AVE 13017 S EBERHART AVE 13365 I S FOREST AVE 13365 S MICHIGAN AVE 11835 S MICHIGAN AVE 11835 S MICHIGAN AVE 11835 S MICHIGAN AVE 11835 S MICHIGAN AVE | Owned by City | RS-2 RS-3 C1-1 RT-4 B3-2 C1-1 RS-3 G1-1 RS-3 B3-2 B3-2 RM-5 RS-3 RS-3 RS-3 RS-3 RS-3 RS-3 RS-3 RS-3 | 9 ROSELAND 9 WEST PULLMAN 9 WEST PULLMAN 9 WEST PULLMAN 9 WEST PULLMAN 9 PULLMAN 9 PULLMAN 9 PULLMAN 9 PULLMAN 9 RIVERDALE 9 WEST PULLMAN | Unverified Verified Verified Verified Verified Verified Unverified | 8/30/2005 - - 6/3/2002 - 2/5/2002 - 1/12/1995 - 12/3/2018 - |
| 25-03-433-008-0000 25-10-310-035-00000 25-10-310-035-00000 25-22-101-008-00000 25-22-101-009-00000 25-22-112-030-00000 25-22-312-020-00000 25-22-312-020-00000 25-22-318-023-00000 25-22-318-023-00000 25-13-102-00000000000000000000000000000000 | 10120 S LAFAYETTE AVE 9424 S BURNISIDE AVE 10059 S MICHIGAN AVE 11038 S EDBROOKE AVE 23 E 111TH PL 10207 S MICHIGAN AVE 11310 S EDBROOKE AVE 11310 S EDBROOKE AVE 11310 S EDBROOKE AVE 11310 S EDBROOKE AVE 11716 S MICHIGAN AVE 11716 S MICHIGAN AVE 11716 S MICHIGAN AVE 11800 S MICHIGAN AVE 11800 S MICHIGAN AVE 11800 S MICHIGAN AVE 11800 S MARYLAND AVE 10505 S EDBROOKE AVE 10410 S CORLISS AVE 10410 S CORLISS AVE 12256 S COTTAGE GROVE AVE 27 E 119TH ST 124 E 116TH ST 1201E 116TH ST 12048 S EDBROOKE AVE 9309 S EVANS AVE 12544 S WALLACE ST 128 E 116TH ST 12048 S EDBROOKE AVE 3355 I S FOREST AVE 3356 E 136TH ST 11917 S MICHIGAN AVE 11835 S MICHIGAN AVE | Owned by City | RS-2 RS-3 C1-1 RT-4 B3-2 C1-1 RS-3 G1-1 RS-3 B3-2 RS-3 RS-3 RS-3 RS-3 RS-3 RS-3 RS-3 RS-3 | 9 ROSELAND 9 WEST PULLMAN 9 PULLMAN 9 PULLMAN 9 PULLMAN 9 PULLMAN 9 ROSELAND 9 PULLMAN 9 WEST PULLMAN 9 ROSELAND 9 RIVERDALE 9 RIVERDALE 9 RIVERDALE 9 RIVERDALE 9 RIVERDALE 9 WEST PULLMAN | Unverified Verified Verified Verified Unverified | 8/30/2005 - - 6/3/2002 - 2/5/2002 - 1/12/1995 - 12/3/2018 - |
| 25-03-433-008-000 25-10-310-035-0000 25-12-101-008-0000 25-22-101-008-0000 25-22-101-008-0000 25-22-101-008-0000 25-22-112-030-0000 25-22-312-0000 25-22-312-0000 25-22-318-002-0000 25-22-318-002-0000 25-138-002-0000 25-138-002-0000 25-12-102-048-0000 25-138-002-0000 25-138-002-0000 25-138-002-0000 25-138-002-0000 25-138-002-0000 25-138-002-0000 25-13-100-0000 25-22-310-001-0000 25-22-310-001-0000 25-22-311-001-0000 25-22-311-001-0000 25-22-311-001-0000 25-23-310-0000 25-23-310-0000 25-23-310-0000 25-23-310-0000 25-23-310-0000 25-23-310-0000 25-23-310-0000 25-34-309-008-0000 25-34-309-008-0000 25-34-309-008-0000 25-34-309-008-0000 25-22-310-00000 25-22-310-00000 25-22-310-00000 25-22-310-0000000 25-22-310-00000 25-22-310-000000 25-22-310-000000 25-22-321-008-0000 25-23-31-201-00000 25-23-31-201-00000 25-15-310-10-00000 25-15-310-10-00000 25-15-310-10-00000 25-15-310-10-00000 25-15-310-10-00000 | 10120 S LAFAYETTE AVE 9424 S BUNNSIDE AVE 10039 S MICHIGAN AVE 11038 S EDBROOKE AVE 23 E 111TH PL 12207 S MICHIGAN AVE 11310 S EDBROOKE AVE 11310 S MICHIGAN AVE 11310 S MICHIGAN AVE 11310 S MICHIGAN AVE 11300 S MARYLAND AVE 10500 S MARYLAND AVE 10500 S MARYLAND AVE 10540 S EDBROOKE AVE 10410 S CORLISS AVE 12256 S COTTAGE GROVE AVE 27 E 119TH ST 201 E 116TH ST 201 E 116TH ST 201 E 116TH ST 11016 S EDBROOKE AVE 10307 S EVANS AVE 12545 S WALLACE ST 128 E 116TH ST 12048 S EDBROOKE AVE 10507 S STATE ST 120148 S EDBROOKE AVE 13017 S EBBRHART AVE 13551 S FOREST AVE 336 E 136TH ST 11917 S MICHIGAN AVE 11919 S MICHIGAN AVE 11835 S MICHIGAN AVE 11835 S MICHIGAN AVE 11835 S EDBROOKE AVE | Owned by City | RS-2 RS-3 C1-1 RT-4 B3-2 C1-1 RS-3 G1-1 RS-3 B3-2 B3-2 B3-2 B3-2 RM-5 RS-3 RS-3 RS-3 RS-3 RS-3 RS-3 RS-3 RS-3 | 9 ROSELAND 9 WEST PULLMAN 9 WEST PULLMAN 9 WEST PULLMAN 9 WEST PULLMAN 9 PULLMAN 9 PULLMAN 9 PULLMAN 9 PULLMAN 9 RUSELAND 9 PULLMAN 9 ROSELAND 9 RIVERDALE | Unverified | 8/30/2005 - - 6/3/2002 - 2/5/2002 - 1/12/1995 - 12/3/2018 - |
| 25-03-433-008-0000 25-10-310-035-0000 25-12-101-008-0000 25-22-101-009-0000 25-22-101-009-0000 25-22-312-0000 25-22-312-0000 25-22-312-0000 25-22-312-00000 25-22-312-0010000 25-22-312-0010000 25-12-313-0010000 25-13-110-0000 25-13-110-0000 25-15-121-032-0000 25-15-121-032-0000 25-15-121-032-0000 25-15-121-032-0000 25-15-121-032-0000 25-15-121-032-0000 25-15-131-001-0000 25-22-311-001-0000 25-22-311-001-0000 25-23-310-0000 25-23-310-0000 25-23-310-0000 25-23-310-00000 25-23-310-00000 25-23-310-00000 25-23-31-001-0000 25-34-309-00000 25-34-309-00000 25-34-309-00000 25-34-309-00000 25-34-309-000000 25-34-309-019-00000 25-32-311-001-00000 25-31-319-010-00000 25-31-319-010-00000 25-31-319-010-0000000000000000000000000000 | 10120 S LAFAYETTE AVE 9424 S BURNSIDE AVE 10039 S MICHIGAN AVE 11038 S EDBROOKE AVE 23 E 111TH PL 12027 S MICHIGAN AVE 11310 S EDBROOKE AVE 11310 S EDBROOKE AVE 11310 S EDBROOKE AVE 11310 S EDBROOKE AVE 11310 S MICHIGAN AVE 11310 S MICHIGAN AVE 11310 S MICHIGAN AVE 11301 S MICHIGAN AVE 11801 S MICHIGAN AVE 11801 S MICHIGAN AVE 11801 S MICHIGAN AVE 11801 S MICHIGAN AVE 10500 S MARYLAND AVE 10505 S EDBROOKE AVE 10410 S CORUSS AVE 12256 S COTTAGE GROVE AVE 27 E 119TH ST 1016 S EDBROOKE AVE 10501 S EDBROOKE AVE 10502 S STATE ST 11015 S EDBROOKE AVE 10507 S STATE ST 13017 S EBERHART AVE 13551 S FOREST AVE 13651 S FOREST AVE 13651 S MICHIGAN AVE 11835 S MICHIGAN AVE 11837 S EDBROOKE AVE | Owned by City | RS-2 RS-3 C1-1 RT-4 B3-2 C1-1 RS-3 G1-1 RS-3 B3-2 B3-2 RM-5 RS-3 RS-3 RS-3 RS-3 RS-3 RS-3 RS-3 RS-3 | 9 ROSELAND 9 WEST PULLMAN 9 WEST PULLMAN 9 WEST PULLMAN 9 WEST PULLMAN 9 PULLMAN 9 PULLMAN 9 PULLMAN 9 ROSELAND 9 PULLMAN 9 RIVERDALE 9 WEST PULLMAN 9 ROSELAND 9 ROSELAND | Unverified Verified Verified Verified Verified Unverified | 8/30/2005 - - 6/3/2002 - 2/5/2002 - 1/12/1995 - 12/3/2018 - |
| 25-03-433-008-0000 25-10-310-035-0000 25-12-101-008-0000 25-22-101-008-0000 25-22-101-009-0000 25-22-112-030-0000 25-22-312-020-0000 25-22-312-020-0000 25-22-318-023-0000 25-22-318-023-0000 25-12-318-023-0000 25-12-318-023-0000 25-13-102-0000 25-15-121-032-0000 25-15-121-032-0000 25-15-121-032-0000 25-15-212-048-0000 25-15-212-048-0000 25-15-212-048-0000 25-22-310-010-0000 25-22-310-010-0000 25-22-310-010-0000 25-22-310-010-0000 25-22-310-010-0000 25-22-310-010-0000 25-23-31-010-0000 25-23-31-010-0000 25-34-309-008-0000 25-34-309-008-0000 25-34-3106-019-0000 25-34-3106-019-0000 25-34-3106-019-0000 25-34-3109-010-0000 25-34-3109-010-0000 25-34-3109-010-0000 25-34-3109-010-0000 25-34-3109-010-0000 25-34-3109-010-0000 25-34-3109-010-0000 25-34-3109-010-0000 25-31-319-012-0000 25-15-313-012-0000 25-15-313-012-0000 25-15-32-015-0000 25-15-32-015-0000 25-15-32-010-0000 25-15-32-010-0000 | 10120 S LAFAYETTE AVE 9424 S BURNISIDE AVE 10059 S MICHIGAN AVE 11038 S EDBROOKE AVE 23 E 111TH PL 10207 S MICHIGAN AVE 11310 S EDBROOKE AVE 11310 S EDBROOKE AVE 11310 S EDBROOKE AVE 11310 S EDBROOKE AVE 11716 S MICHIGAN AVE 11716 S MICHIGAN AVE 11716 S MICHIGAN AVE 11800 S MICHIGAN AVE 11800 S MICHIGAN AVE 11800 S MICHIGAN AVE 11800 S MARYLAND AVE 10505 S MARYLAND AVE 10505 S EDBROOKE AVE 10410 S CORLISS AVE 12256 S COTTAGE GROVE AVE 27 E 119TH ST 124 E 116TH ST 1201 E 116TH ST 1201 E 116TH ST 1201 E 116TH ST 12048 S EDBROOKE AVE 9309 S EVANS AVE 12544 S WALLACE ST 128 E 116TH ST 1291 S FOREST AVE 3355 I S FOREST AVE 3351 S FOREST AVE 3355 I S FOREST AVE 13835 S MICHIGAN AVE 11833 S MICHIGAN AVE 118335 S MICHIGAN AVE 118335 S MICHIGAN AVE 11037 S MICHIGAN AVE | Owned by City | RS-2 RS-3 C1-1 RT-4 B3-2 C1-1 RS-3 G1-1 RS-3 B3-2 RS-3 RS-3 RS-3 RS-3 RS-3 RS-3 RS-3 RS-3 | 9 ROSELAND 9 WEST PULLMAN 9 PULLMAN 9 PULLMAN 9 PULLMAN 9 PULLMAN 9 PULLMAN 9 ROSELAND 9 PULLMAN 9 WEST PULLMAN 9 ROSELAND 9 ROSELAND 9 ROSELAND | Unverified Verified Verified Unverified | 8/30/2005 - - 6/3/2002 - 2/5/2002 - 1/12/1995 - 12/3/2018 - |
| 25-03-433-008-0000 25-10-310-035-0000 25-12-101-008-0000 25-22-101-008-0000 25-22-101-008-0000 25-22-101-008-0000 25-22-112-030-0000 25-22-312-008-0000 25-22-312-008-0000 25-22-318-002-0000 25-22-318-002-0000 25-138-002-0000 25-138-002-0000 25-138-002-0000 25-138-002-0000 25-138-002-0000 25-138-002-0000 25-138-002-0000 25-15-121-032-0000 25-15-121-032-0000 25-27-100-012-0000 25-27-100-012-0000 25-22-314-002-0000 25-22-314-002-0000 25-23-31-001-0000 25-23-31-001-0000 25-23-31-001-0000 25-23-31-001-0000 25-34-310-0000 25-34-310-0000 25-34-310-0000 25-34-310-0000 25-34-310-0000 25-34-310-0000 25-34-310-0000 25-34-310-0000 25-34-310-0000 25-34-310-0000 25-34-310-0000 25-34-310-0000 25-34-310-00000 25-34-310-0000 25-34-310-0000 25-34-310-0000 25-35-32-011-00000 25-15-332-011-0000 25-15-332-011-0000 25-15-332-011-0000 25-15-332-011-0000 25-15-332-011-0000 25-15-332-011-0000 | 10120 S LAFAYETTE AVE 9424 S BUNNSIDE AVE 10039 S MICHIGAN AVE 11038 S EDBROOKE AVE 23 E 111TH PL 12207 S MICHIGAN AVE 11310 S EDBROOKE AVE 11310 S EDBROOKE AVE 11310 S EDBROOKE AVE 11524 S MICHIGAN AVE 11716 S MICHIGAN AVE 11716 S MICHIGAN AVE 11716 S MICHIGAN AVE 11801 S MICHIGAN AVE 11801 S MICHIGAN AVE 11801 S MICHIGAN AVE 11801 S MICHIGAN AVE 10500 S MARYLAND AVE 10504 S MARYLAND AVE 10504 S MARYLAND AVE 10516 S COTTAGE GROVE AVE 127 E 119TH ST 1016 S EDBROOKE AVE 10410 S CORUSS AVE 12545 S COTTAGE GROVE AVE 27 E 119TH ST 201 E 116TH ST 1016 S EDBROOKE AVE 10307 S EBRRANT AVE 12544 S WALLACE ST 128 E 116TH ST 12048 S EDBROOKE AVE 10507 S STATE ST 13017 S EBERHART AVE 13551 S FOREST AVE 13617 S MICHIGAN AVE 11917 S MICHIGAN AVE 11919 S MICHIGAN AVE 11935 S EDBROOKE AVE 10937 S EDBROOKE AVE 11037 S EDBROOKE AVE 11037 S EDBROOKE AVE 11037 S EDBROOKE AVE 11037 S S EDBROOKE AVE 11037 S S EDBROOKE AVE | Owned by City | RS-2 RS-3 C1-1 RT-4 B3-2 C1-1 RS-3 G1-1 RS-3 B3-2 B3-2 B3-2 B3-2 RS-3 RS-3 RS-3 RS-3 RS-3 RS-3 RS-3 RS-3 | 9 ROSELAND 9 WEST PULLMAN 9 WEST PULLMAN 9 WEST PULLMAN 9 WEST PULLMAN 9 PULLMAN 9 PULLMAN 9 PULLMAN 9 RUSELAND 9 PULLMAN 9 RUSELAND 9 PULLMAN 9 RUSELAND 9 RUSERDALE 9 WEST PULLMAN 9 WEST PULMAN 9 WEST PULLMAN 9 WES | Unverified | 8/30/2005 - - 6/3/2002 - 2/5/2002 - 1/12/1995 - 12/3/2018 - |
| 25-03-433-008-0000 25-10-310-035-0000 25-12-101-008-0000 25-22-101-008-0000 25-22-101-009-0000 25-22-112-030-0000 25-22-312-020-0000 25-22-312-020-0000 25-22-318-023-0000 25-22-318-023-0000 25-12-318-023-0000 25-12-318-023-0000 25-13-102-0000 25-15-121-032-0000 25-15-121-032-0000 25-15-121-032-0000 25-15-212-048-0000 25-15-212-048-0000 25-15-212-048-0000 25-22-310-010-0000 25-22-310-010-0000 25-22-310-010-0000 25-22-310-010-0000 25-22-310-010-0000 25-22-310-010-0000 25-23-31-010-0000 25-23-31-010-0000 25-34-309-008-0000 25-34-309-008-0000 25-34-3106-019-0000 25-34-3106-019-0000 25-34-3106-019-0000 25-34-3109-010-0000 25-34-3109-010-0000 25-34-3109-010-0000 25-34-3109-010-0000 25-34-3109-010-0000 25-34-3109-010-0000 25-34-3109-010-0000 25-34-3109-010-0000 25-31-319-012-0000 25-15-313-012-0000 25-15-313-012-0000 25-15-32-015-0000 25-15-32-015-0000 25-15-32-010-0000 25-15-32-010-0000 | 10120 S LAFAYETTE AVE 9424 S BURNISIDE AVE 10059 S MICHIGAN AVE 11038 S EDBROOKE AVE 23 E 111TH PL 10207 S MICHIGAN AVE 11310 S EDBROOKE AVE 11310 S EDBROOKE AVE 11310 S EDBROOKE AVE 11310 S EDBROOKE AVE 11716 S MICHIGAN AVE 11716 S MICHIGAN AVE 11716 S MICHIGAN AVE 11800 S MICHIGAN AVE 11800 S MICHIGAN AVE 11800 S MICHIGAN AVE 11800 S MARYLAND AVE 10505 S MARYLAND AVE 10505 S EDBROOKE AVE 10410 S CORLISS AVE 12256 S COTTAGE GROVE AVE 27 E 119TH ST 124 E 116TH ST 1201 E 116TH ST 1201 E 116TH ST 1201 E 116TH ST 12048 S EDBROOKE AVE 9309 S EVANS AVE 12544 S WALLACE ST 128 E 116TH ST 1291 S FOREST AVE 3355 I S FOREST AVE 3351 S FOREST AVE 3355 I S FOREST AVE 13835 S MICHIGAN AVE 11833 S MICHIGAN AVE 118335 S MICHIGAN AVE 118335 S MICHIGAN AVE 11037 S MICHIGAN AVE | Owned by City | RS-2 RS-3 C1-1 RT-4 B3-2 C1-1 RS-3 G1-1 RS-3 B3-2 RS-3 RS-3 RS-3 RS-3 RS-3 RS-3 RS-3 RS-3 | 9 ROSELAND 9 WEST PULLMAN 9 PULLMAN 9 PULLMAN 9 PULLMAN 9 PULLMAN 9 PULLMAN 9 ROSELAND 9 PULLMAN 9 WEST PULLMAN 9 ROSELAND 9 ROSELAND 9 ROSELAND | Unverified Verified Verified Unverified | 8/30/2005 - - 6/3/2002 - 2/5/2002 - 1/12/1995 - 12/3/2018 - |
| 25-03-433-008-0000 25-10-310-035-0000 25-12-101-008-0000 25-22-101-008-0000 25-22-101-008-0000 25-22-101-008-0000 25-22-112-030-0000 25-22-312-008-0000 25-22-312-008-0000 25-22-318-002-0000 25-22-318-002-0000 25-138-002-0000 25-138-002-0000 25-138-002-0000 25-138-002-0000 25-138-002-0000 25-138-002-0000 25-138-002-0000 25-15-121-032-0000 25-15-121-032-0000 25-27-100-012-0000 25-27-100-012-0000 25-22-314-002-0000 25-22-314-002-0000 25-23-31-001-0000 25-23-31-001-0000 25-23-31-001-0000 25-23-31-001-0000 25-34-310-0000 25-34-310-0000 25-34-310-0000 25-34-310-0000 25-34-310-0000 25-34-310-0000 25-34-310-0000 25-34-310-0000 25-34-310-0000 25-34-310-0000 25-34-310-0000 25-34-310-0000 25-34-310-00000 25-34-310-0000 25-34-310-0000 25-34-310-0000 25-35-32-011-00000 25-15-332-011-0000 25-15-332-011-0000 25-15-332-011-0000 25-15-332-011-0000 25-15-332-011-0000 25-15-332-011-0000 | 10120 S LAFAYETTE AVE 9424 S BUNNSIDE AVE 10039 S MICHIGAN AVE 11038 S EDBROOKE AVE 23 E 111TH PL 12207 S MICHIGAN AVE 11310 S EDBROOKE AVE 11310 S EDBROOKE AVE 11310 S EDBROOKE AVE 11524 S MICHIGAN AVE 11716 S MICHIGAN AVE 11716 S MICHIGAN AVE 11716 S MICHIGAN AVE 11801 S MICHIGAN AVE 11801 S MICHIGAN AVE 11801 S MICHIGAN AVE 11801 S MICHIGAN AVE 10500 S MARYLAND AVE 10504 S MARYLAND AVE 10504 S MARYLAND AVE 10516 S COTTAGE GROVE AVE 127 E 119TH ST 10410 S CORUSS AVE 127 E 119TH ST 1016 S EDBROOKE AVE 10307 S EDBROOKE AVE 10307 S STATE ST 12048 S EDBROOKE AVE 10307 S STATE ST 12017 S EBERHART AVE 1351 S FOREST AVE 1361 S MICHIGAN AVE 11917 S MICHIGAN AVE 11919 S MICHIGAN AVE 11913 S MICHIGAN AVE 11933 S EDBROOKE AVE 10397 S EDBROOKE AVE 10397 S EDBROOKE AVE 110397 S EDBROOKE AVE | Owned by City | RS-2 RS-3 C1-1 RT-4 B3-2 C1-1 RS-3 G1-1 RS-3 B3-2 B3-2 B3-2 B3-2 RS-3 RS-3 RS-3 RS-3 RS-3 RS-3 RS-3 RS-3 | 9 ROSELAND 9 WEST PULLMAN 9 WEST PULLMAN 9 WEST PULLMAN 9 WEST PULLMAN 9 PULLMAN 9 PULLMAN 9 PULLMAN 9 RUSELAND 9 PULLMAN 9 RUSELAND 9 PULLMAN 9 RUSELAND 9 RUSERDALE 9 WEST PULLMAN 9 WEST PULMAN 9 WEST PULLMAN 9 WES | Unverified | 8/30/2005 - - 6/3/2002 - 2/5/2002 - 1/12/1995 - 12/3/2018 - |

| 25-10-324-007-0000 | 10217 S MICHIGAN AVE | Owned by City | - | C1-1 | 9 ROSELAND | Unverified | - |
|--------------------|---------------------------|---------------|---|------|----------------------|--------------------|-------------|
| 25-10-324-036-0000 | 122 E 103RD ST | Owned by City | - | B3-2 | 9 ROSELAND | Unverified | = = |
| 26-06-506-013-0000 | 77 E 93RD ST | Owned by City | - | RS-2 | 9 ROSELAND | Unverified | - |
| 25-22-309-020-0000 | 11722 S MICHIGAN AVE | | | B3-1 | 9 WEST PULLMAN | Unverified | - |
| 25-22-310-003-0000 | 11709 S MICHIGAN AVE | Owned by City | | B3-1 | 9 WEST PULLMAN | Unverified | |
| 25-15-121-023-0000 | 10561 S EDBROOKE AVE | Owned by City | | RS-3 | 9 ROSELAND | Unverified | |
| 25-22-318-024-0000 | 11810 S MICHIGAN AVE | | | B3-2 | 9 WEST PULLMAN | Unverified | |
| | | Owned by City | | | | | - |
| 25-14-101-043-0000 | 10428 S MARYLAND AVE | Owned by City | | RS-3 | 9 PULLMAN | Unverified | - |
| 25-14-102-047-0000 | 10544 S MARYLAND AVE | Owned by City | | RS-3 | 9 PULLMAN | Unverified | - |
| 25-15-212-006-0000 | 10415 S COTTAGE GROVE AVE | Owned by City | - | RS-2 | 9 PULLMAN | Unverified | - |
| 25-35-100-016-0000 | 1108 E 133RD ST | Owned by City | - | RS-3 | 9 RIVERDALE | Unverified | - |
| 25-34-115-031-0000 | 13338 S RIVERDALE AVE | Owned by City | - | RS-3 | 9 RIVERDALE | Unverified | |
| 25-22-319-007-0000 | 11819 S MICHIGAN AVE | Owned by City | - | B3-2 | 9 WEST PULLMAN | Partially Verified | 3/26/1991 - |
| 25-15-309-024-0000 | 10828 S MICHIGAN AVE | Owned by City | | B3-2 | 9 ROSELAND | Verified | 4/19/2005 - |
| 25-27-200-012-0000 | 12534 S COTTAGE GROVE AVE | Owned by City | | M3-3 | 9 RIVERDALE | Verified | 4/20/2007 - |
| 25-22-304-027-0000 | 120 E 116TH ST | | | C1-1 | 9 WEST PULLMAN | Unverified | ,, |
| 25-34-101-004-0000 | 13319 S INDIANA AVE | Owned by City | | RS-2 | 9 RIVERDALE | Verified | 4/7/2010 - |
| | | | | | | | |
| 25-22-314-043-0000 | 130 E 118TH ST | Owned by City | | RS-3 | 9 WEST PULLMAN | Verified | 8/22/1995 - |
| 25-22-217-022-0000 | 11320 S FRONT AVE | Owned by City | | C1-1 | 9 ROSELAND | Verified | 3/10/1997 - |
| 25-34-101-013-0000 | 13300 S PRAIRIE AVE | | | B3-2 | 9 RIVERDALE | Unverified | - |
| 25-22-304-028-0000 | 122 E 116TH ST | Owned by City | - | C1-1 | 9 WEST PULLMAN | Unverified | - |
| 25-27-115-014-0000 | 12042 S EDBROOKE AVE | Owned by City | - | RS-3 | 9 WEST PULLMAN | Unverified | |
| 25-28-414-022-0000 | 12342 S EDBROOKE AVE | Owned by City | - | RS-2 | 9 WEST PULLMAN | Unverified | = = |
| 25-22-303-062-0000 | 374 E KENSINGTON AVE | Owned by City | - | B3-1 | 9 WEST PULLMAN | Unverified | = = |
| 25-15-118-002-0000 | 10503 S STATE ST | Owned by City | - | RS-3 | 9 ROSELAND | Unverified | - |
| 25-15-118-018-0000 | 10551 S STATE ST | Owned by City | | RS-3 | 9 ROSELAND | Unverified | _ |
| 25-15-119-033-0000 | 34 E 107TH ST | Owned by City | | RS-3 | 9 ROSELAND | Unverified | |
| 25-34-101-024-0000 | 234 E 134TH ST | | | RS-2 | 9 RIVERDALE | Unverified | |
| 25-28-207-056-0000 | | | | | | | |
| | 11908 S STATE ST | Owned by City | | B1-1 | 9 WEST PULLMAN | Unverified | |
| 25-22-217-023-0000 | 11326 S FRONT AVE | Owned by City | | M1-2 | 9 ROSELAND | Verified | 3/10/1997 - |
| 25-09-427-020-0000 | 10210 S LA SALLE ST | Owned by City | | RS-2 | 9 ROSELAND | Unverified | - |
| 25-03-404-021-0000 | 454 E 92ND ST | Owned by City | - | RS-2 | 9 CHATHAM | Unverified | - |
| 25-15-310-025-0000 | 10818 S EDBROOKE AVE | Owned by City | - | RS-3 | 9 ROSELAND | Unverified | - |
| 25-15-318-039-0000 | 10944 S EDBROOKE AVE | Owned by City | - | RT-4 | 9 ROSELAND | Unverified | - |
| 25-09-416-018-0000 | 348 W 101ST PL | Owned by City | _ | RS-2 | 9 ROSELAND | Unverified | _ |
| 25-09-423-015-0000 | 10157 S LAFAYETTE AVE | | | RS-2 | 9 ROSELAND | Unverified | |
| 25-03-422-023-0000 | 725 E 93RD ST | | | RS-3 | 9 CHATHAM | Unverified | |
| 25-22-102-035-0000 | 11152 S EDBROOKE AVE | Owned by City | | B1-3 | 9 ROSELAND | Unverified | |
| | 11235 S MICHIGAN AVE | | | | 9 ROSELAND | | |
| 25-22-107-011-0000 | | Owned by City | | B3-3 | | Unverified | - |
| 25-22-112-007-0000 | 11327 S MICHIGAN AVE | Owned by City | | RS-3 | 9 ROSELAND | Unverified | - |
| 25-22-113-020-0000 | 11353 S EDBROOKE AVE | | | RS-3 | 9 ROSELAND | Unverified | - |
| 25-22-113-062-0000 | 11321 S EDBROOKE AVE | Owned by City | - | RS-3 | 9 ROSELAND | Unverified | - |
| 25-22-307-022-0000 | 11614 S MICHIGAN AVE | Owned by City | - | C1-1 | 9 WEST PULLMAN | Unverified | - |
| 25-15-120-029-0000 | 10609 S MICHIGAN AVE | Owned by City | - | RT-4 | 9 ROSELAND | Unverified | = = |
| 25-22-313-024-0000 | 11734 S MICHIGAN AVE | Owned by City | - | B3-1 | 9 WEST PULLMAN | Unverified | - |
| 25-22-314-016-0000 | 135 E 117TH PL | Owned by City | | RS-3 | 9 WEST PULLMAN | Unverified | _ |
| 25-22-318-028-0000 | 11822 S MICHIGAN AVE | Owned by City | | B3-2 | 9 WEST PULLMAN | Unverified | |
| 25-14-101-041-0000 | 10422 S MARYLAND AVE | Owned by City | | RS-3 | 9 PULLMAN | Unverified | |
| 25-15-303-019-0000 | 10753 S EDBROOKE AVE | | | RS-3 | 9 ROSELAND | Unverified | |
| | | Owned by City | | | | | - |
| 25-22-304-035-0000 | 140 E 116TH ST | Owned by City | | RS-3 | 9 WEST PULLMAN | Unverified | |
| 25-09-329-025-0000 | 500 W 103RD ST | Owned by City | | C2-1 | 9 WASHINGTON HEIGHTS | Verified | 5/5/2005 - |
| 25-22-304-032-0000 | 132 E 116TH ST | Owned by City | | RS-3 | 9 WEST PULLMAN | Unverified | - |
| 25-22-304-033-0000 | 134 E 116TH ST | Owned by City | - | RS-3 | 9 WEST PULLMAN | Unverified | - |
| 25-22-304-031-0000 | 130 E 116TH ST | Owned by City | - | RS-3 | 9 WEST PULLMAN | Unverified | - |
| 25-27-114-021-0000 | 12040 S MICHIGAN AVE | Owned by City | - | RS-3 | 9 WEST PULLMAN | Unverified | - |
| 25-27-128-005-0000 | 12201 S INDIANA AVE | Owned by City | _ | RT-4 | 9 WEST PULLMAN | Unverified | _ |
| 25-15-108-010-0000 | 57 E 103RD PL | Owned by City | | RS-3 | 9 ROSELAND | Unverified | |
| 25-15-118-009-0000 | 10523 S STATE ST | Owned by City | | RS-3 | 9 ROSELAND | Unverified | |
| 25-22-320-026-0000 | 11850 S MICHIGAN AVE | Owned by City | | B3-2 | 9 WEST PULLMAN | Unverified | |
| | | | | | | | |
| 25-03-422-001-0000 | 9301 S LYON AVE | Owned by City | | RS-3 | 9 CHATHAM | Unverified | - |
| 25-15-310-036-0000 | 10852 S EDBROOKE AVE | , , | | RS-3 | 9 ROSELAND | Unverified | - |
| 25-15-317-040-0000 | 10925 S WABASH AVE | | | RS-3 | 9 ROSELAND | Unverified | - |
| 25-09-415-004-0000 | 10010 S STATE ST | Owned by City | - | RS-3 | 9 ROSELAND | Unverified | - |
| 25-10-309-022-0000 | 53 E 100TH PL | Owned by City | - | RS-3 | 9 ROSELAND | Unverified | - |
| 25-22-106-022-0000 | 26 E 113TH ST | Owned by City | - | B3-2 | 9 ROSELAND | Unverified | - |
| 25-10-324-017-0000 | 10247 S MICHIGAN AVE | Owned by City | - | B3-1 | 9 ROSELAND | Unverified | - |
| 25-10-324-039-0000 | 132 E 103RD ST | Owned by City | - | B3-2 | 9 ROSELAND | Unverified | - |
| 25-22-306-022-0000 | 357 E KENSINGTON AVE | Owned by City | _ | B3-1 | 9 WEST PULLMAN | Unverified | _ |
| 25-22-307-024-0000 | 11620 S MICHIGAN AVE | Owned by City | | C1-1 | 9 WEST PULLMAN | Unverified | _ |
| 25-22-309-019-0000 | 11718 S MICHIGAN AVE | | | B3-1 | 9 WEST PULLMAN | Unverified | - |
| 25-22-318-025-0000 | 11812 S MICHIGAN AVE | Owned by City | | B3-2 | 9 WEST PULLMAN | Unverified | _ |
| 25-22-319-009-0000 | 11825 S MICHIGAN AVE | Owned by City | | B3-2 | 9 WEST PULLMAN | Unverified | _ |
| | | | | | | | - |
| 25-03-108-036-0000 | 8846 S INDIANA AVE | Owned by City | | RS-2 | 9 CHATHAM | Unverified | 0/20/200= |
| 25-27-100-011-0000 | 25 E 119TH ST | Owned by City | | B3-1 | 9 WEST PULLMAN | Verified | 8/30/2005 - |
| 25-15-310-047-0000 | 10831 S MICHIGAN AVE | | | B3-2 | 9 ROSELAND | Verified | 4/1/2002 - |
| 25-27-128-003-0000 | 12201 S INDIANA AVE | Owned by City | | RT-4 | 9 WEST PULLMAN | Unverified | - |
| 25-27-128-008-0000 | 12215 S INDIANA AVE | | | M3-3 | 9 WEST PULLMAN | Unverified | - |
| 25-28-414-021-0000 | 12340 S EDBROOKE AVE | Owned by City | - | RS-2 | 9 WEST PULLMAN | Unverified | - |
| 25-03-209-021-0000 | 553 E 88TH ST | Owned by City | - | RS-2 | 9 CHATHAM | Verified | 4/25/1996 - |
| 25-15-107-011-0000 | 10353 S STATE ST | Owned by City | | RS-3 | 9 ROSELAND | Unverified | |
| 25-15-109-019-0000 | 118 E 104TH ST | Owned by City | | RS-3 | 9 ROSELAND | Unverified | - |
| 25-15-112-018-0000 | 114 E 104TH PL | Owned by City | | RS-3 | 9 ROSELAND | Unverified | _ |
| 25-34-106-022-0000 | | | | | | Unverified | |
| | 13001 S EBERHART AVE | | | C2-1 | 9 RIVERDALE | | |
| 25-28-207-024-0000 | 11902 S STATE ST | Owned by City | | B1-1 | 9 WEST PULLMAN | Unverified | - |
| 25-22-320-017-0000 | 22 E 119TH ST | Owned by City | | RS-3 | 9 WEST PULLMAN | Unverified | - |
| 25-22-320-023-0000 | 11834 S MICHIGAN AVE | , , | | B3-2 | 9 WEST PULLMAN | Unverified | - |
| 25-03-415-010-0000 | 625 E 92ND PL | | | RS-3 | 9 CHATHAM | Unverified | - |
| 25-10-308-012-0000 | 17 E 100TH ST | Owned by City | - | RS-3 | 9 ROSELAND | Unverified | - |
| 25-15-322-016-0000 | 127 E 110TH ST | Owned by City | - | RT-4 | 9 ROSELAND | Unverified | - |
| 25-15-322-026-0000 | 11036 S EDBROOKE AVE | Owned by City | - | RT-4 | 9 ROSELAND | Unverified | - |
| 25-15-404-052-0000 | 10760 S CHAMPLAIN AVE | | | RS-3 | 9 PULLMAN | Unverified | - |
| 25-22-101-010-0000 | 27 E 111TH PL | Owned by City | | B3-2 | 9 ROSELAND | Unverified | _ |
| 25-22-101-025-0000 | 30 E 112TH ST | Owned by City | | B1-2 | 9 ROSELAND | Unverified | - |
| 25-22-101-025-0000 | 32 E 112TH ST | Owned by City | | B1-2 | 9 ROSELAND | Unverified | _ |
| | | | | | | | - |
| 25-22-112-025-0000 | 11417 S MICHIGAN AVE | | | C1-3 | 9 ROSELAND | Unverified | - |
| 25-22-306-078-0000 | 383 E KENSINGTON AVE | Owned by City | | B3-1 | 9 WEST PULLMAN | Unverified | - |
| 25-22-310-005-0000 | 11717 S MICHIGAN AVE | Owned by City | | B3-1 | 9 WEST PULLMAN | Unverified | = = |
| 25-22-312-021-0000 | 345 E 116TH ST | Owned by City | | RS-3 | 9 WEST PULLMAN | Unverified | - |
| 25-22-318-027-0000 | 11820 S MICHIGAN AVE | Owned by City | - | B3-2 | 9 WEST PULLMAN | Unverified | - |
| 25-22-318-029-0000 | 11824 S MICHIGAN AVE | Owned by City | - | B3-2 | 9 WEST PULLMAN | Unverified | - |
| 25-03-208-037-0000 | 442 E 88TH PL | Owned by City | | RS-2 | 9 CHATHAM | Unverified | - |
| | | | | | | | |
| | | | | | | | |

| \$1.000000000000000000000000000000000000 | | | | | | | | |
|-------------------------------------------------------------------------------------------------------------------------------------------------------------------------------------------------------------------------------------------------------------------------------------------------------------------------------------------------------------------------------------------------------------------------------------------------------------------------------------------------------------------------------------------------------------------------------------------------------------------------------------------------------------------------------------------------------------------------------------------------------------------------------------------------------------------------------------------------------------------------------------------------------------------------------------------------------------------------------------------------------------------------------------------------------------------------------------------------------------------------------------------------------------------------------------------------------------------------------------------------------------------------------------------------------------------------------------------------------------------------------------------------------------------------------------------------------------------------------------------------------------------------------------------------------------------------------------------------------------------------------------------------------------------------------------------------------------------------------------------------------------------------------------------------------------------------------------------------------------------------------------------------------------------------------------------------------------------------------------------------------------------------------------------------------------------------------------------------------------------------------------------------------------------------------------------------------------------------------------------------------------------------------------------------------------------------------------------------------------------------------------------------------------------------------|--------------------|---------------------------|-----------------|-----|---------|----------------------|--------------------|-------------|
| 28.5 1.00 1.00 1.00 1.00 1.00 1.00 1.00 1.00 1.00 1.00 1.00 1.00 1.00 1.00 1.00 1.00 1.00 1.00 1.00 1.00 1.00 1.00 1.00 1.00 1.00 1.00 1.00 1.00 1.00 1.00 1.00 1.00 1.00 1.00 1.00 1.00 1.00 1.00 1.00 1.00 1.00 1.00 1.00 1.00 1.00 1.00 1.00 1.00 1.00 1.00 1.00 1.00 1.00 1.00 1.00 1.00 1.00 1.00 1.00 1.00 1.00 1.00 1.00 1.00 1.00 1.00 1.00 1.00 1.00 1.00 1.00 1.00 1.00 1.00 1.00 1.00 1.00 1.00 1.00 1.00 1.00 1.00 1.00 1.00 1.00 1.00 1.00 1.00 1.00 1.00 1.00 1.00 1.00 1.00 1.00 1.00 1.00 1.00 1.00 1.00 1.00 1.00 1.00 1.00 1.00 1.00 1.00 1.00 1.00 1.00 1.00 1.00 1.00 1.00 1.00 1.00 1.00 1.00 1.00 1.00 1.00 1.00 1.00 1.00 1.00 1.00 1.00 1.00 1.00 1.00 1.00 1.00 1.00 1.00 1.00 1.00 1.00 1.00 1.00 1.00 1.00 1.00 1.00 1.00 1.00 1.00 1.00 1.00 1.00 1.00 1.00 1.00 1.00 1.00 1.00 1.00 1.00 1.00 1.00 1.00 1.00 1.00 1.00 1.00 1.00 1.00 1.00 1.00 1.00 1.00 1.00 1.00 1.00 1.00 1.00 1.00 1.00 1.00 1.00 1.00 1.00 1.00 1.00 1.00 1.00 1.00 1.00 1.00 1.00 1.00 1.00 1.00 1.00 1.00 1.00 1.00 1.00 1.00 1.00 1.00 1.00 1.00 1.00 1.00 1.00 1.00 1.00 1.00 1.00 1.00 1.00 1.00 1.00 1.00 1.00 1.00 1.00 1.00 1.00 1.00 1.00 1.00 1.00 1.00 1.00 1.00 1.00 1.00 1.00 1.00 1.00 1.00 1.00 1.00 1.00 1.00 1.00 1.00 1.00 1.00 1.00 1.00 1.00 1.00 1.00 1.00 1.00 1.00 1.00 1.00 1.00 1.00 1.00 1.00 1.00 1.00 1.00 1.00 1.00 1.00 1.00 1.00 1.00 1.00 1.00 1.00 1.00 1.00 1.00 1.00 1.00 1.00 1.00 1.00 1.00 1.00 1.00 1.00 1.00 1.00 1.00 1.00 1.00 1.00 1.00 1.00 1.00 1.00 1.00 1.00 1.00 | 25-15-121-026-0000 | | Owned by City - | | | 9 ROSELAND | Unverified | - |
| 25-25-05-05-05-05-05-05-05-05-05-05-05-05-05 | 25-15-212-054-0000 | 10400 S CORLISS AVE | Owned by City - | | RS-3 | 9 PULLMAN | Unverified | - |
| 12-22-1-1-1-1-1-1-1-1-1-1-1-1-1-1-1-1-1 | 25-15-228-001-0000 | 10601 S CHAMPLAIN AVE | Owned by City - | | RS-3 | 9 PULLMAN | Unverified | - |
| \$2.22 \$2.50 \$2.50 \$2.50 \$2.50 \$2.50 \$2.50 \$2.50 \$2.50 \$2.50 \$2.50 \$2.50 \$2.50 \$2.50 \$2.50 \$2.50 \$2.50 \$2.50 \$2.50 \$2.50 \$2.50 \$2.50 \$2.50 \$2.50 \$2.50 \$2.50 \$2.50 \$2.50 \$2.50 \$2.50 \$2.50 \$2.50 \$2.50 \$2.50 \$2.50 \$2.50 \$2.50 \$2.50 \$2.50 \$2.50 \$2.50 \$2.50 \$2.50 \$2.50 \$2.50 \$2.50 \$2.50 \$2.50 \$2.50 \$2.50 \$2.50 \$2.50 \$2.50 \$2.50 \$2.50 \$2.50 \$2.50 \$2.50 \$2.50 \$2.50 \$2.50 \$2.50 \$2.50 \$2.50 \$2.50 \$2.50 \$2.50 \$2.50 \$2.50 \$2.50 \$2.50 \$2.50 \$2.50 \$2.50 \$2.50 \$2.50 \$2.50 \$2.50 \$2.50 \$2.50 \$2.50 \$2.50 \$2.50 \$2.50 \$2.50 \$2.50 \$2.50 \$2.50 \$2.50 \$2.50 \$2.50 \$2.50 \$2.50 \$2.50 \$2.50 \$2.50 \$2.50 \$2.50 \$2.50 \$2.50 \$2.50 \$2.50 \$2.50 \$2.50 \$2.50 \$2.50 \$2.50 \$2.50 \$2.50 \$2.50 \$2.50 \$2.50 \$2.50 \$2.50 \$2.50 \$2.50 \$2.50 \$2.50 \$2.50 \$2.50 \$2.50 \$2.50 \$2.50 \$2.50 \$2.50 \$2.50 \$2.50 \$2.50 \$2.50 \$2.50 \$2.50 \$2.50 \$2.50 \$2.50 \$2.50 \$2.50 \$2.50 \$2.50 \$2.50 \$2.50 \$2.50 \$2.50 \$2.50 \$2.50 \$2.50 \$2.50 \$2.50 \$2.50 \$2.50 \$2.50 \$2.50 \$2.50 \$2.50 \$2.50 \$2.50 \$2.50 \$2.50 \$2.50 \$2.50 \$2.50 \$2.50 \$2.50 \$2.50 \$2.50 \$2.50 \$2.50 \$2.50 \$2.50 \$2.50 \$2.50 \$2.50 \$2.50 \$2.50 \$2.50 \$2.50 \$2.50 \$2.50 \$2.50 \$2.50 \$2.50 \$2.50 \$2.50 \$2.50 \$2.50 \$2.50 \$2.50 \$2.50 \$2.50 \$2.50 \$2.50 \$2.50 \$2.50 \$2.50 \$2.50 \$2.50 \$2.50 \$2.50 \$2.50 \$2.50 \$2.50 \$2.50 \$2.50 \$2.50 \$2.50 \$2.50 \$2.50 \$2.50 \$2.50 \$2.50 \$2.50 \$2.50 \$2.50 \$2.50 \$2.50 \$2.50 \$2.50 \$2.50 \$2.50 \$2.50 \$2.50 \$2.50 \$2.50 \$2.50 \$2.50 \$2.50 \$2.50 \$2.50 \$2.50 \$2.50 \$2.50 \$2.50 \$2.50 \$2.50 \$2.50 \$2.50 \$2.50 \$2.50 \$2.50 \$2.50 \$2.50 \$2.50 \$2.50 \$2.50 \$2.50 \$2.50 \$2.50 \$2.50 \$2.50 \$2.50 \$2.50 \$2.50 \$2.50 \$2.50 \$2.50 \$2.50 \$2.5 | 25-15-301-029-0000 | 10744 S MICHIGAN AVE | Owned by City - | | B3-2 | 9 ROSELAND | Unverified | - |
| 1.22 1.22 1.22 1.22 1.22 1.22 1.22 1.22 1.22 1.22 1.22 1.22 1.22 1.22 1.22 1.22 1.22 1.22 1.22 1.22 1.22 1.22 1.22 1.22 1.22 1.22 1.22 1.22 1.22 1.22 1.22 1.22 1.22 1.22 1.22 1.22 1.22 1.22 1.22 1.22 1.22 1.22 1.22 1.22 1.22 1.22 1.22 1.22 1.22 1.22 1.22 1.22 1.22 1.22 1.22 1.22 1.22 1.22 1.22 1.22 1.22 1.22 1.22 1.22 1.22 1.22 1.22 1.22 1.22 1.22 1.22 1.22 1.22 1.22 1.22 1.22 1.22 1.22 1.22 1.22 1.22 1.22 1.22 1.22 1.22 1.22 1.22 1.22 1.22 1.22 1.22 1.22 1.22 1.22 1.22 1.22 1.22 1.22 1.22 1.22 1.22 1.22 1.22 1.22 1.22 1.22 1.22 1.22 1.22 1.22 1.22 1.22 1.22 1.22 1.22 1.22 1.22 1.22 1.22 1.22 1.22 1.22 1.22 1.22 1.22 1.22 1.22 1.22 1.22 1.22 1.22 1.22 1.22 1.22 1.22 1.22 1.22 1.22 1.22 1.22 1.22 1.22 1.22 1.22 1.22 1.22 1.22 1.22 1.22 1.22 1.22 1.22 1.22 1.22 1.22 1.22 1.22 1.22 1.22 1.22 1.22 1.22 1.22 1.22 1.22 1.22 1.22 1.22 1.22 1.22 1.22 1.22 1.22 1.22 1.22 1.22 1.22 1.22 1.22 1.22 1.22 1.22 1.22 1.22 1.22 1.22 1.22 1.22 1.22 1.22 1.22 1.22 1.22 1.22 1.22 1.22 1.22 1.22 1.22 1.22 1.22 1.22 1.22 1.22 1.22 1.22 1.22 1.22 1.22 1.22 1.22 1.22 1.22 1.22 1.22 1.22 1.22 1.22 1.22 1.22 1.22 1.22 1.22 1.22 1.22 1.22 1.22 1.22 1.22 1.22 1.22 1.22 1.22 1.22 1.22 1.22 1.22 1.22 1.22 1.22 1.22 1.22 1.22 1.22 1.22 1.22 1.22 1.22 1.22 1.22 1.22 1.22 1.22 1.22 1.22 1.22 1.22 1.22 1.22 1.22 1.22 1.22 1.22 1.22 1.22 1.22 1.22 1.22 1.22 1.22 1.22 1.22 1.22 1.22 1.22 1.22 1.22 1.22 1.22 1.22 1.22 1.22 1.22 1.22 1.22 1.22 1.22 1.22 1.22 1.22 1.22 1.22 | 25-22-306-026-0000 | 371 E KENSINGTON AVE | Owned by City - | - 6 | B3-1 | 9 WEST PULLMAN | Partially Verified | 9/7/2005 - |
| 2-9-1-1-1-1-1-1-1-1-1-1-1-1-1-1-1-1-1-1- | 25-22-311-013-0000 | 11631 S INDIANA AVE | Owned by City Y | / F | | | Partially Verified | - |
| Part | 25-22-304-034-0000 | 136 E 116TH ST | Owned by City - | | RS-3 | 9 WEST PULLMAN | Unverified | - |
| Part | | | Owned by City - | | RS-3 | 9 CHATHAM | | 7/25/2002 - |
| Part | 25-27-104-040-0000 | 11956 S PRAIRIE AVE | Owned by City - | | RS-3 | 9 WEST PULLMAN | Unverified | - |
| Part | 25-28-414-018-0000 | 12330 S EDBROOKE AVE | Owned by City - | | RS-2 | 9 WEST PULLMAN | Unverified | - |
| 23 15 15 15 15 15 15 15 1 | 25-28-414-019-0000 | 12334 S EDBROOKE AVE | Owned by City - | | RS-2 | 9 WEST PULLMAN | Unverified | - |
| 2.75 1.75 1.75 1.75 1.75 1.75 1.75 1.75 1.75 1.75 1.75 1.75 1.75 1.75 1.75 1.75 1.75 1.75 1.75 1.75 1.75 1.75 1.75 1.75 1.75 1.75 1.75 1.75 1.75 1.75 1.75 1.75 1.75 1.75 1.75 1.75 1.75 1.75 1.75 1.75 1.75 1.75 1.75 1.75 1.75 1.75 1.75 1.75 1.75 1.75 1.75 1.75 1.75 1.75 1.75 1.75 1.75 1.75 1.75 1.75 1.75 1.75 1.75 1.75 1.75 1.75 1.75 1.75 1.75 1.75 1.75 1.75 1.75 1.75 1.75 1.75 1.75 1.75 1.75 1.75 1.75 1.75 1.75 1.75 1.75 1.75 1.75 1.75 1.75 1.75 1.75 1.75 1.75 1.75 1.75 1.75 1.75 1.75 1.75 1.75 1.75 1.75 1.75 1.75 1.75 1.75 1.75 1.75 1.75 1.75 1.75 1.75 1.75 1.75 1.75 1.75 1.75 1.75 1.75 1.75 1.75 1.75 1.75 1.75 1.75 1.75 1.75 1.75 1.75 1.75 1.75 1.75 1.75 1.75 1.75 1.75 1.75 1.75 1.75 1.75 1.75 1.75 1.75 1.75 1.75 1.75 1.75 1.75 1.75 1.75 1.75 1.75 1.75 1.75 1.75 1.75 1.75 1.75 1.75 1.75 1.75 1.75 1.75 1.75 1.75 1.75 1.75 1.75 1.75 1.75 1.75 1.75 1.75 1.75 1.75 1.75 1.75 1.75 1.75 1.75 1.75 1.75 1.75 1.75 1.75 1.75 1.75 1.75 1.75 1.75 1.75 1.75 1.75 1.75 1.75 1.75 1.75 1.75 1.75 1.75 1.75 1.75 1.75 1.75 1.75 1.75 1.75 1.75 1.75 1.75 1.75 1.75 1.75 1.75 1.75 1.75 1.75 1.75 1.75 1.75 1.75 1.75 1.75 1.75 1.75 1.75 1.75 1.75 1.75 1.75 1.75 1.75 1.75 1.75 1.75 1.75 1.75 1.75 1.75 1.75 1.75 1.75 1.75 1.75 1.75 1.75 1.75 1.75 1.75 1.75 1.75 1.75 1.75 1.75 1.75 1.75 1.75 1.75 1.75 1.75 1.75 1.75 1.75 1.75 1.75 1.75 1.75 1.75 1.75 1.75 1.75 1.75 1.75 1.75 1.75 1.75 1.75 1.75 1.75 1.75 1.75 1.75 1.75 1.75 1.75 1.75 1.75 1.75 1.75 1.75 1.75 1.75 | 25-28-415-007-0000 | 12323 S EDBROOKE AVE | Owned by City - | · . | RS-2 | 9 WEST PULLMAN | Unverified | - |
| \$1.51.00.2000 DOIS STRIFTET Commit by Comp. Fig. 3 DOISMAND Devented DOISMAND DOISM | 25-28-415-008-0000 | 12327 S EDBROOKE AVE | Owned by City - | | RS-2 | 9 WEST PULLMAN | Unverified | - |
| 2-1-11-15-55/000 1-11-15-55/000 1-11-15-55/000 1-11-15-55/000 1-11-15-55/000 1-11-15-55/000 1-11-15-55/000 1-11-15-55/000 1-11-15-55/000 1-11-15-55/000 1-11-15-55/000 1-11-15-55/000 1-11-15-55/000 1-11-15-55/000 1-11-15-55/000 1-11-15-55/000 1-11-15-55/000 1-11-15-55/000 1-11-15-55/000 1-11-15-55/000 1-11-15-55/000 1-11-15-55/000 1-11-15-55/000 1-11-15-55/000 1-11-15-55/000 1-11-15-55/000 1-11-15-55/000 1-11-15-55/000 1-11-15-55/000 1-11-15-55/000 1-11-15-55/000 1-11-15-55/000 1-11-15-55/000 1-11-15-55/000 1-11-15-55/000 1-11-15-55/000 1-11-15-55/000 1-11-15-55/000 1-11-15-55/000 1-11-15-55/000 1-11-15-55/000 1-11-15-55/000 1-11-15-55/000 1-11-15-55/000 1-11-15-55/000 1-11-15-55/000 1-11-15-55/000 1-11-15-55/000 1-11-15-55/000 1-11-15-55/000 1-11-15-55/000 1-11-15-55/000 1-11-15-55/000 1-11-15-55/000 1-11-15-55/000 1-11-15-55/000 1-11-15-55/000 1-11-15-55/000 1-11-15-55/000 1-11-15-55/000 1-11-15-55/000 1-11-15-55/000 1-11-15-55/000 1-11-15-55/000 1-11-15-55/000 1-11-15-55/000 1-11-15-55/000 1-11-15-55/000 1-11-15-55/000 1-11-15-55/000 1-11-15-55/000 1-11-15-55/000 1-11-15-55/000 1-11-15-55/000 1-11-15-55/000 1-11-15-55/000 1-11-15-55/000 1-11-15-55/000 1-11-15-55/000 1-11-15-55/000 1-11-15-55/000 1-11-15-55/000 1-11-15-55/000 1-11-15-55/000 1-11-15-55/000 1-11-15-55/000 1-11-15-55/000 1-11-15-55/000 1-11-15-55/000 1-11-15-55/000 1-11-15-55/000 1-11-15-55/000 1-11-15-55/000 1-11-15-55/000 1-11-15-55/000 1-11-15-55/000 1-11-15-55/000 1-11-15-55/000 1-11-15-55/000 1-11-15-55/000 1-11-15-55/000 1-11-15-55/000 1-11-15-55/000 1-11-15-55/000 1-11-15-55/000 1-11-15-55/000 1-11-15-55/000 1-11-15-55/000 1-11-15-55/000 1-11-15-55/000 1-11-15-55/000 1-11-15-55/000 1-11-15-55/000 1-11-15-55/000 1-11-15-55/000 1-11-15-55/000 1-11-15-55/000 1-11-15-55/000 1-11-15-55/000 1-11-15-55/000 1- | 25-28-415-011-0000 | 12337 S EDBROOKE AVE | Owned by City - | | RS-2 | 9 WEST PULLMAN | Unverified | |
| 2-9-18 1-18 1-18 1-18 1-18 1-18 1-18 1-18 1-18 1-18 1-18 1-18 1-18 1-18 1-18 1-18 1-18 1-18 1-18 1-18 1-18 1-18 1-18 1-18 1-18 1-18 1-18 1-18 1-18 1-18 1-18 1-18 1-18 1-18 1-18 1-18 1-18 1-18 1-18 1-18 1-18 1-18 1-18 1-18 1-18 1-18 1-18 1-18 1-18 1-18 1-18 1-18 1-18 1-18 1-18 1-18 1-18 1-18 1-18 1-18 1-18 1-18 1-18 1-18 1-18 1-18 1-18 1-18 1-18 1-18 1-18 1-18 1-18 1-18 1-18 1-18 1-18 1-18 1-18 1-18 1-18 1-18 1-18 1-18 1-18 1-18 1-18 1-18 1-18 1-18 1-18 1-18 1-18 1-18 1-18 1-18 1-18 1-18 1-18 1-18 1-18 1-18 1-18 1-18 1-18 1-18 1-18 1-18 1-18 1-18 1-18 1-18 1-18 1-18 1-18 1-18 1-18 1-18 1-18 1-18 1-18 1-18 1-18 1-18 1-18 1-18 1-18 1-18 1-18 1-18 1-18 1-18 1-18 1-18 1-18 1-18 1-18 1-18 1-18 1-18 1-18 1-18 1-18 1-18 1-18 1-18 1-18 1-18 1-18 1-18 1-18 1-18 1-18 1-18 1-18 1-18 1-18 1-18 1-18 1-18 1-18 1-18 1-18 1-18 1-18 1-18 1-18 1-18 1-18 1-18 1-18 1-18 1-18 1-18 1-18 1-18 1-18 1-18 1-18 1-18 1-18 1-18 1-18 1-18 1-18 1-18 1-18 1-18 1-18 1-18 1-18 1-18 1-18 1-18 1-18 1-18 1-18 1-18 1-18 1-18 1-18 1-18 1-18 1-18 1-18 1-18 1-18 1-18 1-18 1-18 1-18 1-18 1-18 1-18 1-18 1-18 1-18 1-18 1-18 1-18 1-18 1-18 1-18 1-18 1-18 1-18 1-18 1-18 1-18 1-18 1-18 1-18 1-18 1-18 1-18 1-18 1-18 1-18 1-18 1-18 1-18 1-18 1-18 1-18 1-18 1-18 1-18 1-18 1-18 1-18 1-18 1-18 1-18 1-18 1-18 1-18 1-18 1-18 1-18 1-18 1-18 1-18 1-18 1-18 1-18 1-18 1-18 1-18 1-18 1-18 1-18 1-18 1-18 1-18 1-18 1-18 1-18 1-18 1-18 1-18 1-18 1-18 1-18 1-18 1-18 1-18 1-18 1-18 1-18 1-18 1-18 1-18 | 25-15-107-012-0000 | 10355 S STATE ST | Owned by City - | | RS-3 | 9 ROSELAND | Unverified | |
| 2-25-07-25-25-200 1199-15-201-2-2-2-2-2-2-2-2-2-2-2-2-2-2-2-2-2-2 | 25-15-111-045-0000 | 61 E 104TH ST | Owned by City - | | PD 1120 | 9 ROSELAND | Unverified | |
| 2-22-09-25-2000 | 25-34-404-006-0000 | 13421 S EVANS AVE | Owned by City - | | RS-2 | 9 RIVERDALE | Unverified | - |
| 2-09-225-0-1-000 24 19 200-00 20 20 20 20 20 20 | 25-28-207-023-0000 | 11900 S STATE ST | Owned by City - | | B1-1 | 9 WEST PULLMAN | Unverified | - |
| 2-09-12-09-09-09-09-09-09-09-09-09-09-09-09-09- | 25-28-207-025-0000 | 11904 S STATE ST | Owned by City - | | B1-1 | 9 WEST PULLMAN | Unverified | - |
| 25-15-16-25-25-25-25-25-25-25-25-25-25-25-25-25- | 25-09-323-015-0000 | 442 W 102ND ST | Owned by City - | | RS-2 | 9 WASHINGTON HEIGHTS | Unverified | - |
| 25-15-12-16-10-10-10-10-10-10-10-10-10-10-10-10-10- | 25-09-427-033-0000 | 158 W 103RD ST | Owned by City - | | B3-1 | 9 ROSELAND | Unverified | - |
| 2-15-13-16-16-16-20-20-20-20-20-20-20-20-20-20-20-20-20- | 25-10-324-002-0000 | 10207 S MICHIGAN AVE | Owned by City - | . (| C1-1 | 9 ROSELAND | Unverified | |
| 25 1-5 MAJ. 1970 COMMPANIAN AND DESIRED (CO.) 26 1 117 1 17 | 25-15-322-015-0000 | 123 E 110TH ST | Owned by City - | | RT-4 | 9 ROSELAND | Unverified | |
| \$2.23.01.00.000 | 25-15-323-030-0000 | 156 E 111TH ST | Owned by City - | | RT-4 | 9 ROSELAND | Unverified | - |
| 2.2.2.16.2.07.2.00.00 11315 S. CHICKORD OF | 25-15-404-056-0000 | 10770 S CHAMPLAIN AVE | Owned by City - | | RS-3 | 9 PULLMAN | Unverified | - |
| 2-2-2-12-12-00-000 1135 SMERIGAM APT Owned by City | 25-22-101-024-0000 | 26 E 112TH ST | Owned by City - | | B1-2 | 9 ROSELAND | Unverified | - |
| 22-21-13-10-00-000 11123 SERIBODIES AFF Owned by City S-3 9 KOST PALLAND Ownerfied | 25-22-101-027-0000 | 34 E 112TH ST | Owned by City - | | B1-2 | 9 ROSELAND | Unverified | |
| 2-2-2-3-10-2-2-2-2-2-2-2-2-2-2-2-2-2-2-2-2-2-2- | 25-22-112-009-0000 | 11339 S MICHIGAN AVE | Owned by City - | | RS-3 | 9 ROSELAND | Unverified | |
| 25-15-180-0000 13805 SMRIGNA AVE | 25-22-113-006-0000 | 11315 S EDBROOKE AVE | Owned by City - | | RS-3 | 9 ROSELAND | Unverified | |
| 22-23-19-20-20-20-20-20-20-20-20-20-20-20-20-20- | 25-22-310-006-0000 | 11723 S MICHIGAN AVE | Owned by City - | | B3-1 | 9 WEST PULLMAN | Unverified | |
| 25-15-10-15-20-000 100-15-15-15-10-15-15-15-15-15-15-15-15-15-15-15-15-15- | 25-15-120-070-0000 | 10622 S EDBROOKE AVE | Owned by City - | | RS-3 | 9 ROSELAND | Unverified | |
| 25-15-110 10-20-20-20 25-12 10-20-20 25-12 25-20-20-20-20-20-20-20-20-20-20-20-20-20- | 25-22-319-002-0000 | 11805 S MICHIGAN AVE | Owned by City - | | B3-2 | 9 WEST PULLMAN | Unverified | |
| \$1.5 \$1.5 \$1.0 \$1.0 \$1.0 \$1.0 \$1.0 \$1.0 \$1.0 \$1.0 \$1.0 \$1.0 \$1.0 \$1.0 \$1.0 \$1.0 \$1.0 \$1.0 \$1.0 \$1.0 \$1.0 \$1.0 \$1.0 \$1.0 \$1.0 \$1.0 \$1.0 \$1.0 \$1.0 \$1.0 \$1.0 \$1.0 \$1.0 \$1.0 \$1.0 \$1.0 \$1.0 \$1.0 \$1.0 \$1.0 \$1.0 \$1.0 \$1.0 \$1.0 \$1.0 \$1.0 \$1.0 \$1.0 \$1.0 \$1.0 \$1.0 \$1.0 \$1.0 \$1.0 \$1.0 \$1.0 \$1.0 \$1.0 \$1.0 \$1.0 \$1.0 \$1.0 \$1.0 \$1.0 \$1.0 \$1.0 \$1.0 \$1.0 \$1.0 \$1.0 \$1.0 \$1.0 \$1.0 \$1.0 \$1.0 \$1.0 \$1.0 \$1.0 \$1.0 \$1.0 \$1.0 \$1.0 \$1.0 \$1.0 \$1.0 \$1.0 \$1.0 \$1.0 \$1.0 \$1.0 \$1.0 \$1.0 \$1.0 \$1.0 \$1.0 \$1.0 \$1.0 \$1.0 \$1.0 \$1.0 \$1.0 \$1.0 \$1.0 \$1.0 \$1.0 \$1.0 \$1.0 \$1.0 \$1.0 \$1.0 \$1.0 \$1.0 \$1.0 \$1.0 \$1.0 \$1.0 \$1.0 \$1.0 \$1.0 \$1.0 \$1.0 \$1.0 \$1.0 \$1.0 \$1.0 \$1.0 \$1.0 \$1.0 \$1.0 \$1.0 \$1.0 \$1.0 \$1.0 \$1.0 \$1.0 \$1.0 \$1.0 \$1.0 \$1.0 \$1.0 \$1.0 \$1.0 \$1.0 \$1.0 \$1.0 \$1.0 \$1.0 \$1.0 \$1.0 \$1.0 \$1.0 \$1.0 \$1.0 \$1.0 \$1.0 \$1.0 \$1.0 \$1.0 \$1.0 \$1.0 \$1.0 \$1.0 \$1.0 \$1.0 \$1.0 \$1.0 \$1.0 \$1.0 \$1.0 \$1.0 \$1.0 \$1.0 \$1.0 \$1.0 \$1.0 \$1.0 \$1.0 \$1.0 \$1.0 \$1.0 \$1.0 \$1.0 \$1.0 \$1.0 \$1.0 \$1.0 \$1.0 \$1.0 \$1.0 \$1.0 \$1.0 \$1.0 \$1.0 \$1.0 \$1.0 \$1.0 \$1.0 \$1.0 \$1.0 \$1.0 \$1.0 \$1.0 \$1.0 \$1.0 \$1.0 \$1.0 \$1.0 \$1.0 \$1.0 \$1.0 \$1.0 \$1.0 \$1.0 \$1.0 \$1.0 \$1.0 \$1.0 \$1.0 \$1.0 \$1.0 \$1.0 \$1.0 \$1.0 \$1.0 \$1.0 \$1.0 \$1.0 \$1.0 \$1.0 \$1.0 \$1.0 \$1.0 \$1.0 \$1.0 \$1.0 \$1.0 \$1.0 \$1.0 \$1.0 \$1.0 \$1.0 \$1.0 \$1.0 \$1.0 \$1.0 \$1.0 \$1.0 \$1.0 \$1.0 \$1.0 \$1.0 \$1.0 \$1.0 \$1.0 \$1.0 \$1.0 \$1.0 \$1.0 \$1.0 \$1.0 \$1.0 \$1.0 \$1.0 \$1.0 \$1.0 \$1.0 \$1.0 \$1.0 \$1.0 \$1.0 \$1.0 \$1.0 \$1.0 \$1.0 \$1.0 \$1.0 \$1.0 \$1.0 \$1.0 \$1.0 \$1.0 \$1.0 \$1.0 \$1.0 \$1.0 \$1.0 \$1.0 \$1.0 \$1.0 \$1.0 \$1.0 \$1.0 | 25-14-101-032-0000 | 10404 S MARYLAND AVE | Owned by City - | | RS-3 | 9 PULLMAN | Unverified | |
| 2-15-10-000-00000 10715-5 TATE 5T | 25-14-101-042-0000 | 10426 S MARYLAND AVE | Owned by City - | | RS-3 | 9 PULLMAN | Unverified | |
| 25-15-10-0000 10315 SORTE-ST Owned by City V S-3 9 NOSTAND Durally Verified | 25-15-121-076-0000 | 142 E 107TH ST | Owned by City - | | RS-3 | 9 ROSELAND | Unverified | - |
| 2-22-11-12-0000 1301-5 INDIAMA AV | 25-15-300-006-0000 | 10717 S STATE ST | Owned by City - | | RS-3 | 9 ROSELAND | Unverified | - |
| 25-51-06-09-0000 319 E17TH ST Owned by City V M.1-1 9 PULIMAN Unverfiele 2-27-12-03-0000 319 E17TH ST Owned by City V M.1-1 9 WIST PULIMAN Unverfiele 2-27-12-03-0000 319 E17TH ST Owned by City V M.1-1 9 WIST PULIMAN Unverfiele 2-27-12-03-0000 319 E17TH ST Owned by City V M.1-1 9 WIST PULIMAN Unverfiele 2-28-13-03-0000 319 E17TH ST Owned by City V M.1-1 9 WIST PULIMAN Unverfiele 2-28-13-16-000 319-51 WINTERFORM AVE Owned by City V M.1-1 9 WIST PULIMAN Unverfiele 2-28-13-16-000 319-51 WINTERFORM AVE Owned by City V M.1-1 9 WIST PULIMAN Unverfiele 2-28-13-16-000 319-51 WINTERFORM AVE Owned by City V M.1-1 9 WIST PULIMAN Unverfiele 2-28-13-16-000 319-51 WINTERFORM AVE Owned by City V M.1-1 9 WIST PULIMAN Unverfiele 2-28-13-16-000 319-51 WINTERFORM AVE Owned by City V M.1-1 9 WIST PULIMAN Unverfiele 2-28-13-16-000 319-51 WINTERFORM AVE Owned by City V M.1-1 9 WIST PULIMAN Unverfiele 2-28-23-23-24-000 319-31 WINTERFORM AVE Owned by City V M.1-1 9 WIST PULIMAN Unverfiele 2-28-23-23-24-000 319-31 WINTERFORM AVE Owned by City V M.1-1 9 WIST PULIMAN Unverfiele 2-28-23-24-000 31-31 WINTERFORM AVE Owned by City V M.1-1 9 WIST PULIMAN Unverfiele 2-28-23-24-000 31-31 WINTERFORM AVE Owned by City V M.1-1 9 WIST PULIMAN Unverfiele 2-28-23-24-000 31-31 WINTERFORM AVE Owned by City V M.1-1 9 WIST PULIMAN Unverfiele 2-28-23-24-000 31-31 WINTERFORM AVE Owned by City V M.1-1 9 WIST PULIMAN Unverfiele 2-28-23-24-000 31-31 WINTERFORM AVE Owned by City V M.1-1 9 WIST PULIMAN Unverfiele 2-28-23-24-000 31-31 WINTERFORM AVE Owned by City V M.1-1 9 WIST PULIMAN Unverfiele 2-28-23-24-000 31-31 WINTERFORM AVE Owned by City V M.1-1 9 WIST PULIMAN Unverfiele 2-28-23-24-000 31-31 WINTERFORM AVE Owned by City V M.1-1 9 WIST PULIMAN Unverfiele 2-28-23-24-24-000 31-31 WINTERFORM AVE Owned by City V M.1-1 9 WIST PULIMAN Unverfiele 2-28-23-24-24-000 31-31 WINTERFORM AVE Owned by City V M.1-1 9 WIST PULIMAN Unverfiele 2-28-23-24-24-000 31-31 WINTERFORM AVE Owned by City V M.1-1 9 WIST PULIMAN Unverfiele | 25-15-300-008-0000 | 10721 S STATE ST | Owned by City - | | RS-3 | 9 ROSELAND | Unverified | - |
| 22-23-160-00000 1205-5 MORIGAN AVE | | 11633 S INDIANA AVE | | / F | RS-3 | 9 WEST PULLMAN | Partially Verified | - |
| 125-21-20-20000 1231-5 SIDERIORDE AVE | 25-15-406-049-0000 | 10801 S COTTAGE GROVE AVE | Owned by City Y | / / | M1-1 | 9 PULLMAN | Unverified | - |
| 25.28 25.28 25.28 25.28 25.28 25.28 25.28 25.28 25.28 25.28 25.28 25.28 25.28 25.28 25.28 25.28 25.28 25.28 25.28 25.28 25.28 25.28 25.28 25.28 25.28 25.28 25.28 25.28 25.28 25.28 25.28 25.28 25.28 25.28 25.28 25.28 25.28 25.28 25.28 25.28 25.28 25.28 25.28 25.28 25.28 25.28 25.28 25.28 25.28 25.28 25.28 25.28 25.28 25.28 25.28 25.28 25.28 25.28 25.28 25.28 25.28 25.28 25.28 25.28 25.28 25.28 25.28 25.28 25.28 25.28 25.28 25.28 25.28 25.28 25.28 25.28 25.28 25.28 25.28 25.28 25.28 25.28 25.28 25.28 25.28 25.28 25.28 25.28 25.28 25.28 25.28 25.28 25.28 25.28 25.28 25.28 25.28 25.28 25.28 25.28 25.28 25.28 25.28 25.28 25.28 25.28 25.28 25.28 25.28 25.28 25.28 25.28 25.28 25.28 25.28 25.28 25.28 25.28 25.28 25.28 25.28 25.28 25.28 25.28 25.28 25.28 25.28 25.28 25.28 25.28 25.28 25.28 25.28 25.28 25.28 25.28 25.28 25.28 25.28 25.28 25.28 25.28 25.28 25.28 25.28 25.28 25.28 25.28 25.28 25.28 25.28 25.28 25.28 25.28 25.28 25.28 25.28 25.28 25.28 25.28 25.28 25.28 25.28 25.28 25.28 25.28 25.28 25.28 25.28 25.28 25.28 25.28 25.28 25.28 25.28 25.28 25.28 25.28 25.28 25.28 25.28 25.28 25.28 25.28 25.28 25.28 25.28 25.28 25.28 25.28 25.28 25.28 25.28 25.28 25.28 25.28 25.28 25.28 25.28 25.28 25.28 25.28 25.28 25.28 25.28 25.28 25.28 25.28 25.28 25.28 25.28 25.28 25.28 25.28 25.28 25.28 25.28 25.28 25.28 25.28 25.28 25.28 25.28 25.28 25.28 25.28 25.28 25.28 25.28 25.28 25.28 25.28 25.28 25.28 25.28 25.28 25.28 25.28 25.28 25.28 25.28 25.28 25.28 25.28 25.28 25.28 25.28 25.28 25.28 25.28 25.28 25.28 25.28 25.28 25.28 25.2 | 25-22-316-001-0000 | 319 E 117TH ST | | | M1-1 | 9 WEST PULLMAN | Unverified | - |
| 2-2-2-10-00000 322 KERSMOTON AVE | 25-27-129-033-0000 | 12254 S MICHIGAN AVE | Owned by City - | | B3-1 | 9 WEST PULLMAN | Unverified | - |
| 2-5-5-11-027-0000 | 25-28-415-010-0000 | 12333 S EDBROOKE AVE | Owned by City - | | RS-2 | 9 WEST PULLMAN | Unverified | - |
| 25-51-19-014-0000 | 25-22-303-065-0000 | 382 E KENSINGTON AVE | Owned by City - | | B3-1 | 9 WEST PULLMAN | Unverified | - |
| 25-51-19-08-0000 | 25-15-112-017-0000 | 10421 S MICHIGAN AVE | Owned by City - | . (| C1-1 | 9 ROSELAND | Unverified | - |
| 25-51-19-097-0000 1095-55 MiCHGMAN M2 | 25-15-119-014-0000 | 10549 S WABASH AVE | Owned by City - | | RS-3 | 9 ROSELAND | Unverified | |
| 2-22-20-20-37-20000 | 25-15-119-038-0000 | 46 E 107TH ST | Owned by City - | | B1-1 | 9 ROSELAND | Unverified | |
| 25-3-3-1-1-1-1-1-1-1-1-1-1-1-1-1-1-1-1-1- | 25-15-119-057-0000 | 10564 S MICHIGAN AVE | Owned by City - | | RS-3 | 9 ROSELAND | Unverified | |
| 22-71-02-28-0000 | 25-28-205-047-0000 | 109 W 119TH ST | Owned by City - | | B1-1 | 9 WEST PULLMAN | Unverified | |
| 2-2-2-21-003-0000 312-1979-157 Owned by City - 8-3 9 MSET PULLMAN Unverfilled - 2-2-2-2-2-2-2-2-2-2-2-2-2-2-2-2-2-2- | 25-34-314-020-0000 | 541 E 134TH ST | Owned by City - | | M1-1 | 9 RIVERDALE | Unverified | - |
| 2.52.234.002.0000 432 E 19191 ST Owned by City - R5.3 9 MSET PULLMAN Unverified | 25-27-102-028-0000 | 11938 S MICHIGAN AVE | | | B3-1 | 9 WEST PULLMAN | Unverified | - |
| 25.93-180 1905 25 1908 15 | 25-22-321-003-0000 | 11839 S MICHIGAN AVE | Owned by City - | | B3-2 | 9 WEST PULLMAN | Unverified | - |
| 25-15-318-011-0000 10925 S MCHIGAN AVE Owned by City 83-2 9 ROSELAND Unverfied | 25-22-324-002-0000 | 332 E 119TH ST | Owned by City - | | RS-3 | 9 WEST PULLMAN | Unverified | - |
| 25-15-318-017-0000 | 25-03-404-020-0000 | 452 E 92ND ST | Owned by City - | | RS-2 | 9 CHATHAM | Unverified | - |
| 25-13-131-180-180000 | 25-15-318-011-0000 | 10925 S MICHIGAN AVE | Owned by City - | | B3-2 | 9 ROSELAND | Unverified | - |
| 25-21-01-01-0000 29 £ 111Th PL | 25-15-318-017-0000 | 10941 S MICHIGAN AVE | Owned by City - | | B3-2 | 9 ROSELAND | Unverified | - |
| 25-10-24-000-000 10209 S MICHIGAN AVE | | | | | | | | - |
| 13-22-112-000-000 | 25-22-101-011-0000 | | Owned by City - | | B3-2 | 9 ROSELAND | Unverified | - |
| 52-22-16-05-20000 | | | | | | | | |
| 25-23-100-000 355 EKRISHOTION AVE | | | | | | | | - |
| 1707 SMICHIGAN AVE | | | | | | | | |
| 25-15-120-002000 | | | | | | | | |
| 25-15-10-012-0000 | | | | | | | | - |
| 25-15-1216/7040000 | | | | | | | | - |
| 25-15-18-074-0000 GSB E 105TH PL Owned by City R-3 SPULLMAN Unverified | | | | | | | | - |
| 25-15-310-390-000 1075-8 INDIANA AVE | | | | | | | | - |
| 25-15-310-039-0000 | | | | | | | | - |
| 15-28_206-020-0000 | | | | | | | | |
| 25-27-114-017-0000 35 E 120TH ST | | | | | | | | |
| 25-10-317-035-0000 | | | | | | | | |
| 25-22-304-000-0000 | | | | | | | | 6/27/2005 - |
| 25-15-118-032-0000 | | | | | | | | - |
| 25-28-415-009-0000 | | | | | | | | |
| 25-28-415-009-0000 | | | | | | | | 8/30/2005 - |
| 25-22-303-061-0000 | | | | | | | | - |
| 25-22-303-061-0000 372 E KENSINGTON AVE | | | | | | | | - |
| 25-22-304-025-0000 | | | | | | | | - |
| 25-15-119-056-0000 | | | | | | | | - |
| 25-34-106-021-0000 | | | | | | | | - |
| 25-22-321-002-0000 | | | | | | | | - |
| 25-15-311-038-0000 | | | | | | | | - |
| 25-15-321-012-0000 | | | | | | | | - |
| 25-09-422-013-0000 | | | | | | | | |
| 25-10-308-011-0000 15 E 100TH ST Owned by City - RS-3 9 ROSELAND Unverified | | | | | | | | - |
| 25-10-323-048-0000 28 E 103RD ST Owned by City - B3-1 9 ROSELAND Unverified - - - 25-10-324-001-0000 10205 S MICHIGAN AVE Owned by City - RT-4 9 ROSELAND Unverified - - - 25-21-01-023-0000 11029 S EDBROOKE AVE Owned by City - RT-4 9 ROSELAND Unverified - - - 25-21-01-023-0000 24 E 112TH ST Owned by City - B1-2 9 ROSELAND Unverified - - - 25-22-101-023-0000 11341 S MICHIGAN AVE Owned by City - R5-3 9 ROSELAND Unverified - - - 25-22-112-011-0000 11343 S MICHIGAN AVE Owned by City - R5-3 9 ROSELAND Unverified - - 25-22-112-026-0000 11421 S MICHIGAN AVE Owned by City - R5-3 9 ROSELAND Unverified - - 25-22-113-015-0000 11341 S EDBROOKE AVE Owned by City - R5-3 9 ROSELAND Unverified - - 25-22-313-015-0000 11616 S MICHIGAN AVE Owned by City - R5-3 9 ROSELAND Unverified - - 25-22-313-027-0000 11616 S MICHIGAN AVE Owned by City - R5-3 9 ROSELAND Unverified - - 25-22-313-027-0000 11742 S MICHIGAN AVE Owned by City - R5-1 9 WEST PULLMAN Unverified - 25-22-313-027-0000 10400 S MARYLAND AVE Owned by City - R5-2 9 WASHINGTON HEIGHTS Unverified - 25-03-311-013-0000 10400 S MARYLAND AVE Owned by City - | | | | | | | | - |
| 25-10-324-001-0000 | | | | | | | | - |
| 25-15-323-010-0000 11029 S EDBROOKE AVE Owned by City - RT-4 9 ROSELAND Unverified | | | | | | | | |
| 25-22-101-023-0000 24 E 112TH ST Owned by City - B1-2 9 ROSELAND Unverified - - - 25-22-112-010-000 11341 S MICHIGAN AVE Owned by City - RS-3 9 ROSELAND Unverified - - - - - - - - - - - - - - - - - - - - - - - - - - - - - - - - - - - - - - - - - - - - - - - - - - - - - - - - - - - - - - - - - - - - - - - - - - - - - - - - - - - | | | | | | | | - |
| 25-22-112-010-0000 11341 S MICHIGAN AVE Owned by City - R5-3 9 ROSELAND Unverified | | | | | | | | - |
| 25-22-112-016-0000 11343 S MICHIGAN AVE Owned by City - R5-3 9 ROSELAND Unverified | | | | | | | | - |
| 25-22-112-026-0000 | | | | | | | | - |
| 25-22-113-015-0000 11341 S EDBROOKE AVE Owned by City - RS-3 9 ROSELAND Unverified | | | | | | | | _ |
| 25-22-307-023-0000 11616 S MICHIGAN AVE Owned by City - C1-1 9 WEST PULLMAN Unverified - 25-23-313-027-0000 11742 S MICHIGAN AVE Owned by City - B3-1 9 WEST PULLMAN Unverified - 25-14-101-301-3000 10400 S MARYLAND AVE Owned by City - R5-3 9 PULLMAN Unverified - 25-09-311-013-0000 10047 S LOWE AVE Owned by City - B3-2 9 WASHINGTON HEIGHTS Unverified - 25-15-310-043-0000 10813 S MICHIGAN AVE Owned by City - B3-2 9 ROSELAND Unverified - 25-28-414-020-00000 12336 S EDBROOKE AVE Owned by City - R5-2 9 WEST PULLMAN Unverified - 25-34-312-016-0000 13633 S NIDIANA AVE Owned by City - B3-1 9 RIVERDALE Unverified - 5-34-312-016-0000 13633 S NIDIANA AVE Owned by City - B3-1 9 RIVERDALE Unverified - 5-34-312-016-0000 13633 S NIDIANA AVE Owned by City - B3-1 9 RIVERDALE Unverified - 5-34-312-016-0000 13633 S NIDIANA AVE Owned by City - B3-1 9 RIVERDALE Unverified - 5-34-312-016-0000 13633 S NIDIANA AVE Owned by City - B3-1 9 RIVERDALE Unverified - 5-34-312-016-0000 13633 S NIDIANA AVE Owned by City - B3-1 9 RIVERDALE Unverified - 5-34-312-016-0000 13633 S NIDIANA AVE Owned by City - B3-1 9 RIVERDALE Unverified - 5-34-312-016-0000 13633 S NIDIANA AVE Owned by City - B3-1 9 RIVERDALE Unverified - 5-34-312-016-0000 13633 S NIDIANA AVE Owned by City - B3-1 9 RIVERDALE Unverified - 5-34-312-016-0000 13633 S NIDIANA AVE Owned by City - B3-1 9 RIVERDALE Unverified - 5-34-312-016-0000 13633 S NIDIANA AVE Owned by City - B3-1 9 RIVERDALE Unverified - 5-34-312-016-0000 13633 S NIDIANA AVE Owned by City - B3-1 9 RIVERDALE Unverified - 5-34-312-016-0000 13633 S NIDIANA AVE OWNED AVE - 5-34-312- | | | | | | | | - |
| 25-22-313-027-0000 11742 \$ MICHIGAN AVE Owned by City - B3-1 9 WEST PULLMAN Unverified | | | | | | | | _ |
| 25:14-101-031-0000 10400 S MARYLAND AVE Owned by City - RS-3 9 PULLMAN Unverified - - - - - - - - - - - - - - - - - - - - - - - - - - - - - - - - - - - - - - - - - - - - - - - - - - - - - - - - - - - - - - - - - - - - - - - - - - - - - - - - - - - - - - - - - - - - - - - - <t< td=""><td></td><td></td><td></td><td></td><td></td><td></td><td></td><td>_</td></t<> | | | | | | | | _ |
| 25-09-311-013-0000 10047 \$ LOWE AVE Owned by City - RS-2 9 WASHINGTON HEIGHTS Unverified - 25-15-310-043-0000 10813 \$ MICHIGAN AVE Owned by City - B3-2 9 ROSELAND Unverified - 25-28-414-0200000 12336 \$ EDBROOKE AVE Owned by City - RS-2 9 WEST PULIMAN Unverified - 25-34-312-016-0000 13633 \$ INDIANA AVE Owned by City - B3-1 9 RIVERDALE Unverified | | | | | | | | - |
| 25-15-310-043-0000 10813 S MICHIGAN AVE Owned by City - B3-2 9 ROSELAND Unverified - - 25-28-414-020-0000 12336 S EDBROOKE AVE Owned by City - RS-2 9 WEST PULLMAN Unverified - - 25-34-312-016-0000 13633 S INDIANA AVE Owned by City - B3-1 9 RIVERDALE Unverified - | | | | | | | | - |
| 25-28-414-020-0000 12336 S EDBROOKE AVE Owned by City - RS-2 9 WEST PULLMAN Unverified - - 25-34-312-016-0000 13633 S INDIANA AVE Owned by City - B3-1 9 RIVERDALE Unverified - - - | | | | | | | | _ |
| 25-34-312-016-0000 13633 S INDIANA AVE Owned by City - B3-1 9 RIVERDALE Unverified - | | | | | | | | _ |
| | | | | | | | | _ |
| • • | | | | | | | | - |
| | | | | | | | | |

| 25-34-404-014-0000 | 13416 S CORLISS AVE | Owned by City | - | RS-2 | 9 RIVERDALE | Unverified | - | - |
|--------------------|-------------------------------------|-----------------------------|---|------|----------------------|--------------------|---|---|
| 25-34-103-030-0000 | 13300 S DR MARTIN LUTHER KING JR DR | Owned by City | - | RS-2 | 9 RIVERDALE | Partially Verified | - | - |
| 25-34-312-073-0000 | 213 E 136TH PL | Owned by City | - | RS-2 | 9 RIVERDALE | Partially Verified | - | - |
| 25-10-309-057-0000 | 10048 S MICHIGAN AVE | Owned by City | - | C1-1 | 9 ROSELAND | Partially Verified | - | - |
| 25-34-407-007-0000 | 13425 S MARYLAND AVE | Owned by City | - | RS-2 | 9 RIVERDALE | Unverified | - | - |
| 25-15-310-011-0000 | 10833 S MICHIGAN AVE | Owned by City | - | B3-2 | 9 ROSELAND | Unverified | - | - |
| 25-34-408-005-0000 | 919 E 134TH ST | Owned by City | _ | RS-2 | 9 RIVERDALE | Unverified | _ | _ |
| 25-34-309-025-0000 | 356 E 136TH ST | Owned by City | _ | RS-2 | 9 RIVERDALE | Partially Verified | _ | _ |
| 25-22-306-012-0000 | 333 E KENSINGTON AVE | Owned by City | | B3-1 | 9 WEST PULLMAN | Unverified | | |
| | | | - | | | | - | - |
| 25-34-408-015-0000 | 957 E 134TH ST | Owned by City | - | RS-2 | 9 RIVERDALE | Unverified | - | - |
| 25-28-204-024-0000 | 11918 S LA SALLE ST | Owned by City | - | RS-3 | 9 WEST PULLMAN | Unverified | - | - |
| 25-34-404-003-0000 | 13409 S EVANS AVE | Owned by City | - | RS-2 | 9 RIVERDALE | Unverified | - | - |
| 25-34-304-002-0000 | 13400 S ST LAWRENCE AVE | Owned by City | - | M1-1 | 9 RIVERDALE | Unverified | - | - |
| 25-34-403-035-0000 | 636 E 134TH PL | Owned by City | - | RS-2 | 9 RIVERDALE | Unverified | - | - |
| 25-34-403-005-0000 | 621 E 134TH ST | Owned by City | - | RS-2 | 9 RIVERDALE | Unverified | = | - |
| 25-15-203-031-0000 | 625 E 103RD ST | Owned by City | - | B3-1 | 9 ROSELAND | Unverified | - | - |
| 25-22-106-013-0000 | 31 E 112TH PL | Owned by City | - | B3-2 | 9 ROSELAND | Unverified | - | - |
| 25-27-114-018-0000 | 39 E 120TH PL | Owned by City | - | RS-3 | 9 WEST PULLMAN | Unverified | - | - |
| 25-22-310-021-0000 | 147 E 117TH ST | Owned by City | _ | RS-3 | 9 WEST PULLMAN | Partially Verified | _ | _ |
| 25-15-318-005-0000 | 10911 S MICHIGAN AVE | Owned by City | _ | B3-2 | 9 ROSELAND | Unverified | _ | _ |
| 25-03-422-002-0000 | 9311 S LYON AVE | Owned by City | | RS-3 | 9 CHATHAM | Partially Verified | | |
| | | | - | | | , | - | - |
| 25-34-406-026-0000 | 13430 S MARYLAND AVE | Owned by City | - | RS-2 | 9 RIVERDALE | Unverified | - | - |
| 25-34-301-011-0000 | 349 E 134TH ST | Owned by City | - | RS-2 | 9 RIVERDALE | Unverified | - | - |
| 25-34-308-007-0000 | 13569 S INDIANA AVE | Owned by City | - | B3-1 | 9 RIVERDALE | Unverified | - | - |
| 25-27-115-018-0000 | 12048 S EDBROOKE AVE | Owned by City | - | RS-3 | 9 WEST PULLMAN | Unverified | - | - |
| 25-15-302-037-0000 | 10709 S MICHIGAN AVE | Owned by City | - | B3-2 | 9 ROSELAND | Unverified | - | - |
| 25-15-218-056-0000 | 10500 S CORLISS AVE | Owned by City | - | RS-3 | 9 PULLMAN | Partially Verified | - | - |
| 25-15-321-017-0000 | 11034 S WABASH AVE | Owned by City | - | B3-2 | 9 ROSELAND | Unverified | - | - |
| 25-15-322-004-0000 | 11017 S MICHIGAN AVE | Owned by City | - | B1-3 | 9 ROSELAND | Unverified | - | - |
| 25-34-301-014-0000 | 13423 S FOREST AVE | Owned by City | - | RS-2 | 9 RIVERDALE | Unverified | - | - |
| 25-34-406-018-0000 | 13420 S MARYLAND AVE | Owned by City | - | RS-2 | 9 RIVERDALE | Unverified | - | - |
| 25-34-403-006-0000 | 625 E 134TH ST | Owned by City | - | RS-2 | 9 RIVERDALE | Unverified | - | - |
| 25-22-106-017-0000 | 10 E 113TH ST | Owned by City | _ | B3-2 | 9 ROSELAND | Unverified | = | _ |
| 25-34-300-012-0000 | 251 E 134TH ST | Owned by City | _ | RS-2 | 9 RIVERDALE | Unverified | _ | _ |
| 25-34-408-003-0000 | 911 E 134TH ST | Owned by City | _ | RS-2 | 9 RIVERDALE | Unverified | _ | _ |
| | | | | | | | | |
| 25-15-302-013-0000 | 10749 S MICHIGAN AVE | Owned by City | - | B3-2 | 9 ROSELAND | Partially Verified | - | - |
| 25-34-300-013-0000 | 257 E 134TH ST | Owned by City | - | RS-2 | 9 RIVERDALE | Unverified | - | - |
| 25-34-407-015-0000 | 13431 S MARYLAND AVE | Owned by City | - | RS-2 | 9 RIVERDALE | Unverified | - | - |
| 25-34-403-040-0000 | 656 E 134TH PL | Owned by City | - | RS-2 | 9 RIVERDALE | Unverified | - | - |
| 25-22-314-006-0000 | 11757 S MICHIGAN AVE | Owned by City | - | B3-1 | 9 WEST PULLMAN | Unverified | - | - |
| 25-22-321-046-0000 | 126 E 119TH ST | Owned by City | - | RS-3 | 9 WEST PULLMAN | Unverified | - | - |
| 25-34-103-029-0000 | 13312 S DR MARTIN LUTHER KING JR DR | Owned by City | - | RS-2 | 9 RIVERDALE | Partially Verified | = | - |
| 25-34-403-023-0000 | 729 E 134TH ST | Owned by City | - | RS-2 | 9 RIVERDALE | Unverified | - | - |
| 25-34-101-022-0000 | 226 E 134TH ST | Owned by City | - | RS-2 | 9 RIVERDALE | Unverified | - | - |
| 25-22-318-022-0000 | 34 E 118TH PL | Owned by City | - | RS-3 | 9 WEST PULLMAN | Unverified | - | _ |
| 25-34-407-003-0000 | 13409 S MARYLAND AVE | Owned by City | _ | RS-2 | 9 RIVERDALE | Partially Verified | _ | _ |
| 25-34-403-034-0000 | 632 E 134TH PL | Owned by City | _ | RS-2 | 9 RIVERDALE | Unverified | _ | _ |
| 25-34-404-018-0000 | 13432 S CORLISS AVE | Owned by City | | RS-2 | 9 RIVERDALE | Unverified | | |
| 25-34-302-016-0000 | 426 E 134TH PL | | - | M1-1 | | Unverified | - | - |
| | | Owned by City | - | | 9 RIVERDALE | | - | - |
| 25-34-312-050-0000 | 305 E 137TH ST | Owned by City | - | RS-2 | 9 RIVERDALE | Unverified | - | - |
| 25-34-310-002-0000 | 13615 S INDIANA AVE | Owned by City | - | B3-1 | 9 RIVERDALE | Unverified | - | - |
| 25-34-407-011-0000 | 13431 S MARYLAND AVE | Owned by City | - | RS-2 | 9 RIVERDALE | Unverified | - | - |
| 25-34-406-008-0000 | 13429 S CORLISS AVE | Owned by City | - | RS-2 | 9 RIVERDALE | Unverified | - | - |
| 25-34-403-014-0000 | 657 E 134TH ST | Owned by City | - | RS-2 | 9 RIVERDALE | Unverified | - | - |
| 25-27-126-030-0000 | 12204 S MICHIGAN AVE | Owned by City | - | RS-3 | 9 WEST PULLMAN | Unverified | - | - |
| 25-34-308-011-0000 | 231 E 135TH PL | Owned by City | - | RS-2 | 9 RIVERDALE | Unverified | - | - |
| 25-27-126-041-0000 | 12208 S MICHIGAN AVE | Owned by City | - | RS-3 | 9 WEST PULLMAN | Unverified | = | - |
| 25-34-403-002-0000 | 609 E 134TH ST | Owned by City | - | RS-2 | 9 RIVERDALE | Unverified | - | - |
| 25-03-404-026-0000 | 411 E 91ST PL | Owned by City | - | RS-2 | 9 CHATHAM | Unverified | - | - |
| 25-34-301-015-0000 | 13427 S FOREST AVE | Owned by City | - | RS-2 | 9 RIVERDALE | Unverified | - | - |
| 25-09-312-020-0000 | 10018 S PARNELL AVE | Owned by City | _ | RS-2 | 9 WASHINGTON HEIGHTS | Partially Verified | = | _ |
| 25-09-328-010-0000 | 10200 S PARNELL AVE | Owned by City | _ | RS-2 | 9 WASHINGTON HEIGHTS | Unverified | = | _ |
| 25-03-404-018-0000 | 448 E 92ND ST | Owned by City | _ | RS-2 | 9 CHATHAM | Unverified | _ | _ |
| 25-22-110-012-0000 | 31 E 113TH PL | Owned by City | | B3-2 | 9 ROSELAND | Unverified | | |
| 25-22-306-002-0000 | 305 E KENSINGTON AVE | Owned by City | | B3-1 | 9 WEST PULLMAN | Partially Verified | | |
| | | | - | RT-4 | | | - | - |
| 25-22-103-041-0000 | 11117 S EDBROOKE AVE | Owned by City | - | | 9 ROSELAND | Partially Verified | - | - |
| 25-27-111-007-0000 | 12021 S INDIANA AVE | Owned by City | - | RS-3 | 9 WEST PULLMAN | Unverified | - | - |
| 25-34-403-004-0000 | 617 E 134TH ST | Owned by City | - | RS-2 | 9 RIVERDALE | Unverified | - | - |
| 25-15-109-007-0000 | 10353 S MICHIGAN AVE | Owned by City | - | C1-1 | 9 ROSELAND | Unverified | - | - |
| 25-15-317-024-0000 | 10912 S MICHIGAN AVE | Owned by City | - | B3-2 | 9 ROSELAND | Unverified | - | - |
| 25-09-427-041-0000 | 126 W 103RD ST | Owned by City | - | B3-1 | 9 ROSELAND | Unverified | - | - |
| 25-34-310-007-0000 | 227 E 136TH ST | Owned by City | - | RS-2 | 9 RIVERDALE | Unverified | - | - |
| 25-34-406-012-0000 | 13449 S CORLISS AVE | Owned by City | - | RS-2 | 9 RIVERDALE | Unverified | - | - |
| 25-28-203-004-0000 | 217 W 119TH ST | Owned by City | - | B1-1 | 9 WEST PULLMAN | Unverified | - | - |
| 25-34-403-041-0000 | 658 E 134TH PL | Owned by City | - | RS-2 | 9 RIVERDALE | Unverified | - | - |
| 25-34-310-054-0000 | 328 E 136TH PL | Owned by City | - | RS-2 | 9 RIVERDALE | Unverified | - | - |
| 25-34-310-053-0000 | 324 E 136TH PL | Owned by City | - | RS-2 | 9 RIVERDALE | Unverified | - | - |
| 25-09-328-011-0000 | 10202 S PARNELL AVE | Owned by City | _ | RS-2 | 9 WASHINGTON HEIGHTS | Unverified | = | _ |
| 25-34-406-013-0000 | 13400 S MARYLAND AVE | Owned by City | _ | RS-2 | 9 RIVERDALE | Unverified | _ | _ |
| 25-34-408-013-0000 | 951 E 134TH ST | Owned by City | _ | RS-2 | 9 RIVERDALE | Unverified | | |
| 25-34-404-002-0000 | 13405 S EVANS AVE | | - | | | Unverified | - | - |
| | | Owned by City | - | RS-2 | 9 RIVERDALE | | - | - |
| 25-22-112-005-0000 | 11323 S MICHIGAN AVE | Owned by City | - | B3-2 | 9 ROSELAND | Unverified | - | - |
| 25-22-314-004-0000 | 11747 S MICHIGAN AVE | Owned by City | - | B3-1 | 9 WEST PULLMAN | Unverified | - | - |
| 25-15-310-042-0000 | 10811 S MICHIGAN AVE | Owned by City | - | B3-2 | 9 ROSELAND | Unverified | - | - |
| 25-34-101-020-0000 | 13336 S PRAIRIE AVE | Owned by City | - | RM-5 | 9 RIVERDALE | Partially Verified | - | - |
| 25-34-404-016-0000 | 13424 S CORLISS AVE | Owned by City | - | RS-2 | 9 RIVERDALE | Unverified | - | - |
| 25-34-310-022-0000 | 313 E 136TH ST | Owned by City | - | RS-2 | 9 RIVERDALE | Unverified | - | - |
| 25-28-205-022-0000 | 11949 S LA SALLE ST | Owned by City | - | RS-3 | 9 WEST PULLMAN | Unverified | - | - |
| 25-15-119-039-0000 | 46 E 107TH ST | Owned by City | - | B1-1 | 9 ROSELAND | Unverified | - | - |
| 25-27-116-017-0000 | 12052 S INDIANA AVE | Owned by City | - | RS-3 | 9 WEST PULLMAN | Unverified | - | - |
| 25-34-407-005-0000 | 13417 S MARYLAND AVE | Owned by City | - | RS-2 | 9 RIVERDALE | Unverified | - | - |
| 25-34-406-004-0000 | 13413 S CORLISS AVE | Owned by City | - | RS-2 | 9 RIVERDALE | Unverified | - | - |
| 25-33-202-002-0000 | 13340 S INDIANA AVE | Owned by City | _ | M1-1 | 9 RIVERDALE | Unverified | _ | _ |
| 25-34-102-010-0000 | 13304 S CALUMET AVE | Owned by City | _ | RS-2 | 9 RIVERDALE | Unverified | _ | _ |
| 25-27-126-029-0000 | 12200 S MICHIGAN AVE | Owned by City | _ | RS-3 | 9 WEST PULLMAN | Unverified | _ | |
| 25-27-126-029-0000 | 915 E 134TH ST | Owned by City Owned by City | _ | RS-2 | 9 RIVERDALE | Unverified | | |
| | | | - | | | | - | - |
| 25-34-102-011-0000 | 13310 S CALUMET AVE | Owned by City | - | RS-2 | 9 RIVERDALE | Unverified | - | - |
| 25-34-404-019-0000 | 13436 S CORLISS AVE | Owned by City | - | RS-2 | 9 RIVERDALE | Unverified | - | - |
| 25-22-306-016-0000 | 343 E KENSINGTON AVE | Owned by City | - | B3-1 | 9 WEST PULLMAN | Unverified | - | - |
| 25-34-308-006-0000 | 13569 S INDIANA AVE | Owned by City | - | B3-1 | 9 RIVERDALE | Unverified | - | - |
| 25-34-300-014-0000 | 261 E 134TH ST | Owned by City | - | RS-2 | 9 RIVERDALE | Partially Verified | - | - |
| | | | | | | | | |

| 25-22-106-034-0000 | 11254 S MICHIGAN AVE | Owned by City | - | B1-3 | 9 ROSELAND | Unverified | - | - |
|----------------------------------------------------------------------------------------------------------------------------------------------------------------------------------------------------------------------------------------------------------------------------------------------------------------------------------------------------------------------------------------------------------------------------------------------------------------------------------------------------------------------------------------------------------------------------------------------------------------------------------------------------------------------------------------------------------------------------------------------------------------------------------------------------------------------------------------------------------------------------------------|--------------------------------------------------------------------------------------------------------------------------------------------------------------------------------------------------------------------------------------------------------------------------------------------------------------------------------------------------------------------------------------------------------------------------------------------------------------------------------------------------------------------------------------------------------------------------------------------------------------------------------------------------------------------------------------------------------------------------------------------------------------------------------------------------------------------------------------------------------------------------------------------------------------------------------------------------------------------------------------------------------------------------------------------------------------------------------------------------------------------------------------------------------------------------------------------------------------------------------------------------------------------------------------------------------------------------------------------------------------------------------------------------------------------------------------------------------------------------------------------------------------------------------------------------------------------------------------------------------------------------------------------------------------------------------------------------------------------------------------------------------------------------------------------------------------------------------------------------------------------------------------------------------------------------------------------------------------------------------------------------------------------------------------------------------------------------------------------------------------------------------|-------------------------------------------------------------------------------------------------------------------------------------------------------------------------------------------------------------------------------------------------------------------------------------------------------------------------------------------------------------------------------------------------------------------------------------------------------------------------------------------------------------------------------------------------------------------------------------------------------------------------------------------------------------------------------------------------------------------------------------------------------------------------------------------------------------------------------------------------------------------------------------------------------------------------------------------------------------------------------------------------------------------------------------------------------------------------------------------------------------------------------------------------------------------------------------------------------------------------------------------------------------------|----------------------------|------------------------------------------------------------------------------------------------------------------------------------------------------------------------------------------------------------------------------------------------------------------------------------------------------------------------------------------------------------------------------------------------------------------------------------------------------------------------------------------------------------------------------------------------------------------------------------------------------------------------------------------------------------------------------------------------------|--------------------------------------------------------------------------------------------------------------------------------------------------------------------------------------------------------------------------------------------------------------------------------------------------------------------------------------------------------------------------------------------------------------------------------------------------------------------------------------------------------------------------------------------------------------------------------------------------------------------------------------------------------------------------------------------------------------------------------------------------------------------|------------------------------------------------------------------------------------------------------------------------------------------------------------------------------------------------------------------------------------------------------------------------------------------------------------------------------------------------------------------------------------------------------------------------------------------------------------------------------------------------------------------------------------------------------------------------------------------------------------------------------------------------------------------------------------------------------------------------------------------------------------------------------------------|-----------------------|---|
| 25-22-110-024-0000 | 11340 S MICHIGAN AVE | Owned by City | - | B3-2 | 9 ROSELAND | Unverified | - | - |
| 25-34-312-075-0000 | 13701 S LEYDEN AVE | Owned by City | - | B3-1 | 9 RIVERDALE | Partially Verified | - | - |
| 25-34-406-017-0000 | 13416 S MARYLAND AVE | Owned by City | - | RS-2 | 9 RIVERDALE | Unverified | - | - |
| 25-27-129-037-0000 | 41 E 122ND PL | Owned by City | - | RS-3 | 9 WEST PULLMAN | Unverified | _ | _ |
| 25-34-404-005-0000 | 13417 S EVANS AVE | | _ | RS-2 | 9 RIVERDALE | Unverified | | |
| | | Owned by City | - | | | | - | - |
| 25-34-116-013-0000 | 13276 S VERNON AVE | Owned by City | - | RS-3 | 9 RIVERDALE | Unverified | - | - |
| 25-34-314-023-0000 | 549 E 134TH ST | Owned by City | - | M1-1 | 9 RIVERDALE | Unverified | - | - |
| 25-34-403-010-0000 | 641 E 134TH ST | Owned by City | - | RS-2 | 9 RIVERDALE | Unverified | - | - |
| 25-22-310-019-0000 | 143 E 117TH ST | Owned by City | - | RS-3 | 9 WEST PULLMAN | Unverified | - | - |
| 25-34-102-029-0000 | 306 E 134TH ST | Owned by City | - | RS-2 | 9 RIVERDALE | Unverified | - | - |
| 25-34-403-012-0000 | 649 E 134TH ST | Owned by City | - | RS-2 | 9 RIVERDALE | Unverified | - | - |
| 25-15-301-031-0000 | 10752 S MICHIGAN AVE | Owned by City | - | B3-2 | 9 ROSELAND | Unverified | - | - |
| 25-15-309-021-0000 | 10814 S MICHIGAN AVE | Owned by City | _ | B3-2 | 9 ROSELAND | Unverified | _ | _ |
| 25-15-310-002-0000 | 10805 S MICHIGAN AVE | Owned by City | _ | B3-2 | 9 ROSELAND | Unverified | _ | _ |
| | | | | | 9 CHATHAM | | | |
| 25-03-425-033-0000 | 9375 S BURNSIDE AVE | Owned by City | - | RS-3 | | Unverified | - | - |
| 25-28-219-004-0000 | 12109 S YALE AVE | Owned by City | - | RS-2 | 9 WEST PULLMAN | Unverified | - | - |
| 25-34-406-003-0000 | 13409 S CORLISS AVE | Owned by City | - | RS-2 | 9 RIVERDALE | Unverified | - | - |
| 25-27-111-011-0000 | 12002 S PRAIRIE AVE | Owned by City | - | RS-3 | 9 WEST PULLMAN | Unverified | - | - |
| 25-22-306-014-0000 | 339 E KENSINGTON AVE | Owned by City | - | B3-1 | 9 WEST PULLMAN | Unverified | - | - |
| 25-15-107-017-0000 | 10354 S WABASH AVE | Owned by City | - | RS-3 | 9 ROSELAND | Partially Verified | - | - |
| 25-27-112-020-0000 | 12008 S CALUMET AVE | Owned by City | - | RS-3 | 9 WEST PULLMAN | Unverified | - | - |
| 25-22-308-012-0000 | 119 E 116TH ST | Owned by City | _ | RS-3 | 9 WEST PULLMAN | Unverified | _ | _ |
| 25-22-314-036-0000 | 11738 S INDIANA AVE | Owned by City | _ | RS-3 | 9 WEST PULLMAN | Unverified | _ | _ |
| | | | | | | | | |
| 25-34-308-005-0000 | 13565 S INDIANA AVE | Owned by City | - | B3-1 | 9 RIVERDALE | Unverified | - | - |
| 25-22-109-009-0000 | 23 E 113TH ST | Owned by City | - | B3-2 | 9 ROSELAND | Unverified | - | - |
| 25-34-312-039-0000 | 300 E 137TH ST | Owned by City | - | RS-2 | 9 RIVERDALE | Unverified | - | - |
| 25-34-403-045-0000 | 712 E 134TH PL | Owned by City | - | RS-2 | 9 RIVERDALE | Unverified | - | - |
| 25-22-304-013-0000 | 125 E KENSINGTON AVE | Owned by City | - | RS-3 | 9 WEST PULLMAN | Unverified | - | - |
| 25-34-314-021-0000 | 549 E 134TH ST | Owned by City | - | M1-1 | 9 RIVERDALE | Unverified | _ | - |
| 25-09-303-001-0000 | 9901 S LOWE AVE | Owned by City | _ | RS-2 | 9 WASHINGTON HEIGHTS | Unverified | _ | _ |
| 25-22-107-025-0000 | 11238 S EDBROOKE AVE | Owned by City | | B1-3 | 9 ROSELAND | Unverified | _ | |
| | | | - | | | | - | - |
| 25-27-115-019-0000 | 12048 S EDBROOKE AVE | Owned by City | - | RS-3 | 9 WEST PULLMAN | Unverified | - | - |
| 25-34-103-006-0000 | 13327 S CALUMET AVE | Owned by City | - | RS-2 | 9 RIVERDALE | Unverified | - | - |
| 25-34-406-014-0000 | 13404 S MARYLAND AVE | Owned by City | - | RS-2 | 9 RIVERDALE | Unverified | - | - |
| 25-34-305-009-0000 | 343 E 134TH PL | Owned by City | - | RS-2 | 9 RIVERDALE | Unverified | - | - |
| 25-15-303-012-0000 | 10725 S EDBROOKE AVE | Owned by City | - | RS-3 | 9 ROSELAND | Partially Verified | - | - |
| 25-34-312-009-0000 | 13725 S LEYDEN AVE | Owned by City | _ | B3-1 | 9 RIVERDALE | Partially Verified | _ | _ |
| | | | _ | RS-3 | 9 RIVERDALE | Unverified | | |
| 25-34-114-005-0000 | 13320 S ST LAWRENCE AVE | Owned by City | - | | | | - | - |
| 25-34-103-014-0000 | 13336 S DR MARTIN LUTHER KING JR DR | Owned by City | - | RS-2 | 9 RIVERDALE | Unverified | - | - |
| 25-34-403-008-0000 | 633 E 134TH ST | Owned by City | - | RS-2 | 9 RIVERDALE | Unverified | - | - |
| 25-34-403-007-0000 | 629 E 134TH ST | Owned by City | - | RS-2 | 9 RIVERDALE | Unverified | - | - |
| 25-22-306-077-0000 | 381 E KENSINGTON AVE | Owned by City | - | B3-1 | 9 WEST PULLMAN | Unverified | - | - |
| 25-15-301-024-0000 | 10728 S MICHIGAN AVE | Owned by City | - | B3-2 | 9 ROSELAND | Unverified | _ | - |
| 25-22-306-015-0000 | 341 E KENSINGTON AVE | Owned by City | _ | B3-1 | 9 WEST PULLMAN | Unverified | _ | _ |
| 25-34-407-010-0000 | 13431 S MARYLAND AVE | Owned by City | _ | RS-2 | 9 RIVERDALE | Unverified | _ | _ |
| | | | _ | RS-3 | | Unverified | | |
| 25-27-116-019-0000 | 12056 S INDIANA AVE 613 E 134TH ST | Owned by City | - | RS-2 | 9 WEST PULLMAN 9 RIVERDALE | | - | - |
| 25-34-403-003-0000 | | Owned by City | - | | | Unverified | - | - |
| 25-22-312-061-0000 | 11622 S FRONT AVE | Owned by City | - | M1-1 | 9 WEST PULLMAN | Partially Verified | - | - |
| 25-34-103-011-0000 | 13320 S DR MARTIN LUTHER KING JR DR | Owned by City | - | RS-2 | 9 RIVERDALE | Unverified | - | - |
| 25-27-111-012-0000 | 12006 S PRAIRIE AVE | Owned by City | - | RS-3 | 9 WEST PULLMAN | Unverified | - | - |
| 25-34-403-033-0000 | 628 E 134TH PL | Owned by City | - | RS-2 | 9 RIVERDALE | Unverified | - | - |
| 25-22-308-011-0000 | 117 E 116TH ST | Owned by City | - | RS-3 | 9 WEST PULLMAN | Unverified | = | - |
| 25-09-330-010-0000 | 446 W 102ND PL | Owned by City | - | RS-2 | 9 WASHINGTON HEIGHTS | Unverified | - | - |
| 25-22-321-045-0000 | 126 E 119TH ST | Owned by City | - | RS-3 | 9 WEST PULLMAN | Unverified | - | - |
| 25-27-116-018-0000 | 12054 S INDIANA AVE | Owned by City | - | RS-3 | 9 WEST PULLMAN | Unverified | _ | - |
| 25-22-307-006-0000 | 15 E 116TH ST | Owned by City | _ | RS-3 | 9 WEST PULLMAN | Unverified | _ | _ |
| 25-34-111-012-0000 | 13258 S FORRESTVILLE AVE | Owned by City | _ | RS-3 | 9 RIVERDALE | Unverified | _ | _ |
| 25-15-302-011-0000 | 10739 S MICHIGAN AVE | Owned by City | _ | B3-2 | 9 ROSELAND | Unverified | _ | _ |
| 25-15-322-007-0000 | 11029 S MICHIGAN AVE | | _ | B1-3 | 9 ROSELAND | Unverified | | |
| | | Owned by City | - | | | | - | - |
| 25-34-112-008-0000 | 13236 S ST LAWRENCE AVE | Owned by City | - | RS-3 | 9 RIVERDALE | Partially Verified | - | - |
| 25-22-308-010-0000 | 115 E 116TH ST | Owned by City | - | B3-1 | 9 WEST PULLMAN | Unverified | - | - |
| 25-28-203-021-0000 | 11955 S YALE AVE | Owned by City | - | RS-3 | 9 WEST PULLMAN | Unverified | - | - |
| 25-22-317-014-0000 | 354 E 118TH ST | Owned by City | - | M1-1 | 9 WEST PULLMAN | Partially Verified | = | - |
| 25-22-107-032-0000 | 11227 S MICHIGAN AVE | Owned by City | - | B1-3 | 9 ROSELAND | Partially Verified | - | - |
| 25-15-310-040-0000 | 10809 S MICHIGAN AVE | Owned by City | - | B3-2 | | | | _ |
| 25-15-302-024-0000 | 10720 S EDBROOKE AVE | Owned by City | | | 9 ROSELAND | Unverified | | |
| | 207 W 119TH ST | | | DC 2 | 9 ROSELAND | Unverified | - | |
| 25-28-203-008-0000 | | | | RS-3 | 9 ROSELAND | Partially Verified | - | - |
| | | Owned by City | - | RS-2 | 9 ROSELAND 9 WEST PULLMAN | Partially Verified Unverified | - | - |
| 25-34-404-015-0000 | 13420 S CORLISS AVE | Owned by City | - | RS-2 RS-2 | 9 ROSELAND 9 WEST PULLMAN 9 RIVERDALE | Partially Verified Unverified Unverified | - - - | - |
| 25-22-319-008-0000 | 13420 S CORLISS AVE 11821 S MICHIGAN AVE | Owned by City Owned by City | - - - | RS-2 RS-2 B3-2 | 9 ROSELAND 9 WEST PULLMAN 9 RIVERDALE 9 WEST PULLMAN | Partially Verified Unverified Unverified Partially Verified | - - - - | - |
| 25-22-319-008-0000 25-10-308-013-0000 | 13420 S CORLISS AVE 11821 S MICHIGAN AVE 21 E 100TH ST | Owned by City Owned by City Owned by City | - - - | RS-2 RS-2 B3-2 RS-3 | 9 ROSELAND 9 WEST PULLMAN 9 RIVERDALE 9 WEST PULLMAN 9 ROSELAND | Partially Verified Unverified Unverified Partially Verified Partially Verified | - - - - - | - |
| 25-22-319-008-0000 | 13420 S CORLISS AVE 11821 S MICHIGAN AVE | Owned by City Owned by City | - | RS-2 RS-2 B3-2 | 9 ROSELAND 9 WEST PULLMAN 9 RIVERDALE 9 WEST PULLMAN | Partially Verified Unverified Unverified Partially Verified | - | - |
| 25-22-319-008-0000 25-10-308-013-0000 | 13420 S CORLISS AVE 11821 S MICHIGAN AVE 21 E 100TH ST | Owned by City Owned by City Owned by City | - - - | RS-2 RS-2 B3-2 RS-3 | 9 ROSELAND 9 WEST PULLMAN 9 RIVERDALE 9 WEST PULLMAN 9 ROSELAND | Partially Verified Unverified Unverified Partially Verified Partially Verified | - | |
| 25-22-319-008-0000 25-10-308-013-0000 25-34-103-013-0000 25-34-312-066-0000 | 13420 S CORLISS AVE 11821 S MICHIGAN AVE 21 E 100TH ST 13330 S DR MARTIN LUTHER KING JR DR | Owned by City Owned by City Owned by City Owned by City Owned by City | - - - | RS-2 RS-2 B3-2 RS-3 RS-2 | 9 ROSELAND 9 WEST PULLMAN 9 RIVERDALE 9 WEST PULLMAN 9 ROSELAND 9 RIVERDALE 9 RIVERDALE | Partially Verified Unverified Unverified Partially Verified Partially Verified Unverified | | - |
| 25-22-319-008-0000 25-10-308-013-0000 25-34-103-013-0000 25-34-312-066-0000 25-34-312-015-0000 | 13420 S CORLISS AVE 11821 S MICHIGAN AVE 21 E 100TH ST 13330 S DR MARTIN LUTHER KING JR DR 13765 S LEYDEN AVE 13635 S INDIANA AVE | Owned by City Owned by City Owned by City Owned by City Owned by City Owned by City | - - - | RS-2 RS-2 B3-2 RS-3 RS-2 B3-1 B3-1 | 9 ROSELAND 9 WEST PULLMAN 9 RIVERDALE 9 WEST PULLMAN 9 ROSELAND 9 RIVERDALE 9 RIVERDALE 9 RIVERDALE | Partially Verified Unverified Unverified Partially Verified Partially Verified Unverified Partially Verified Unverified | | |
| 25-22-319-008-0000 25-10-308-013-0000 25-34-103-013-0000 25-34-312-066-0000 25-34-312-015-0000 25-34-316-019-0000 | 13420 S CORLISS AVE 11821 S MICHIGAN AVE 21 E 100TH ST 13330 S DR MARTIN LUTHER KING JR DR 13765 S LEYDEN AVE 13635 S INDIANA AVE 13320 S VERNON AVE | Owned by City Owned by City Owned by City Owned by City Owned by City Owned by City Owned by City | - - - | RS-2 RS-2 B3-2 RS-3 RS-2 B3-1 B3-1 | 9 ROSELAND 9 WEST PULLMAN 9 RIVERDALE 9 WEST PULLMAN 9 ROSELAND 9 RIVERDALE 9 RIVERDALE 9 RIVERDALE 9 RIVERDALE | Partially Verified Unverified Unverified Partially Verified Partially Verified Unverified Unverified Unverified Unverified | | |
| 25-22-319-008-0000 25-10-308-013-0000 25-34-10313-0000 25-34-312-066-0000 25-34-312-015-0000 25-34-116-019-0000 25-28-203-005-0000 | 13420 S CORLISS AVE 11821 S MICHIGAN AVE 21 E 100TH ST 13330 S DR MARTIN LUTHER KING JR DR 13765 S LEYDEN AVE 13635 S INDIANA AVE 13320 S VERNON AVE 215 W 119TH ST | Owned by City | - - - - - - | RS-2 RS-2 B3-2 RS-3 RS-2 B3-1 B3-1 RS-3 B1-1 | 9 ROSELAND 9 WEST PULLMAN 9 RIVERDALE 9 WEST PULLMAN 9 ROSELAND 9 RIVERDALE 9 RIVERDALE 9 RIVERDALE 9 RIVERDALE 9 RIVERDALE 9 WEST PULLMAN | Partially Verified Unverified Unverified Partially Verified Partially Verified Unverified Unverified Unverified Unverified Unverified | | - |
| 25-22-319-008-0000 25-10-308-013-0000 25-34-103-013-0000 25-34-312-066-0000 25-34-312-015-0000 25-34-312-015-0000 25-34-315-015-0000 25-34-305-0000 25-34-305-0000 | 13420 \$ CORUSS AVE 11821 \$ MICHIGAN AVE 21 £ 1007H \$ 5T 13330 \$ DR MARTIN LUTHER KING JR DR 13765 \$ LEYDEN AVE 13635 \$ INDIANA AVE 13320 \$ VERNON AVE 215 W 119TH \$T 337 £ 134TH PL | Owned by City Owned by City | - - - | RS-2 RS-2 B3-2 RS-3 RS-2 B3-1 B3-1 RS-3 B1-1 RS-2 | 9 ROSELAND 9 WEST PULLMAN 9 RIVERDALE 9 WEST PULLMAN 9 ROSELAND 9 RIVERDALE 9 RIVERDALE 9 RIVERDALE 9 RIVERDALE 9 RIVERDALE 9 WEST PULLMAN 9 RIVERDALE | Partially Verified Unverified Unverified Partially Verified Partially Verified Unverified Unverified Unverified Unverified Unverified | | |
| 25-22-319-008-0000 25-10-308-013-0000 25-34-103-013-0000 25-34-312-066-0000 25-34-312-015-0000 25-34-116-019-0000 25-34-305-008-0000 25-34-305-008-0000 25-34-117-009-0000 | 13420 S CORLISS AVE 11821 S MICHIGAN AVE 21 E 10071 H 13765 S LEYDEN AVE 13765 S LEYDEN AVE 13320 S VERNON AVE 13320 S VERNON AVE 215 W 11971 H ST 337 E 13471 P L 12059 S INDIANA AVE | Owned by City Owned by City | - - - - - - | RS-2 RS-2 B3-2 RS-3 RS-2 B3-1 B3-1 RS-3 B1-1 RS-2 RS-3 | 9 ROSELAND 9 WEST PULLMAN 9 RIVERDALE 9 WEST PULLMAN 9 ROSELAND 9 RIVERDALE 9 RIVERDALE 9 RIVERDALE 9 RIVERDALE 9 RIVERDALE 9 WEST PULLMAN 9 RIVERDALE 9 WEST PULLMAN | Partially Verified Unverified Unverified Partially Verified Partially Verified Unverified Unverified Unverified Unverified Unverified Unverified Unverified | | |
| 25-22-319-008-0000 25-10-308-013-0000 25-34-103-013-0000 25-34-312-066-0000 25-34-312-015-0000 25-34-312-015-0000 25-34-315-015-0000 25-34-305-0000 25-34-305-0000 | 13420 \$ CORUSS AVE 11821 \$ MICHIGAN AVE 21 £ 1007H \$ 5T 13330 \$ DR MARTIN LUTHER KING JR DR 13765 \$ LEYDEN AVE 13635 \$ INDIANA AVE 13320 \$ VERNON AVE 215 W 119TH \$T 337 £ 134TH PL | Owned by City Owned by City | - - - - - - | RS-2 RS-2 B3-2 RS-3 RS-2 B3-1 B3-1 RS-3 B1-1 RS-2 | 9 ROSELAND 9 WEST PULLMAN 9 RIVERDALE 9 WEST PULLMAN 9 ROSELAND 9 RIVERDALE 9 RIVERDALE 9 RIVERDALE 9 RIVERDALE 9 RIVERDALE 9 WEST PULLMAN 9 RIVERDALE | Partially Verified Unverified Unverified Partially Verified Partially Verified Unverified Unverified Unverified Unverified Unverified | | |
| 25-22-319-008-0000 25-10-308-013-0000 25-34-103-013-0000 25-34-312-066-0000 25-34-312-015-0000 25-34-116-019-0000 25-34-305-008-0000 25-34-305-008-0000 25-34-117-009-0000 | 13420 S CORLISS AVE 11821 S MICHIGAN AVE 21 E 10071 H 13765 S LEYDEN AVE 13765 S LEYDEN AVE 13320 S VERNON AVE 13320 S VERNON AVE 215 W 11971 H ST 337 E 13471 P L 12059 S INDIANA AVE | Owned by City Owned by City | - - - - - - | RS-2 RS-2 B3-2 RS-3 RS-2 B3-1 B3-1 RS-3 B1-1 RS-2 RS-3 | 9 ROSELAND 9 WEST PULLMAN 9 RIVERDALE 9 WEST PULLMAN 9 ROSELAND 9 RIVERDALE 9 RIVERDALE 9 RIVERDALE 9 RIVERDALE 9 RIVERDALE 9 WEST PULLMAN 9 RIVERDALE 9 WEST PULLMAN | Partially Verified Unverified Unverified Partially Verified Partially Verified Unverified Unverified Unverified Unverified Unverified Unverified Unverified | | |
| 25-22-319-008-0000 25-10-308-013-0000 25-34-131-013-0000 25-34-312-015-0000 25-34-312-015-0000 25-34-312-015-0000 25-28-203-005-0000 25-34-305-008-0000 25-32-117-009-0000 25-22-120-019-0000 | 13420 S CORLISS AVE 11821 S MICHIGAN AVE 21 E 1007H ST 13330 S DR MARTIN LUTHER KING JR DR 13765 S LEYDEN AVE 13363 S INDIANA AVE 13320 S VERNON AVE 215 W 119TH ST 337 E 134TH PL 12059 S INDIANA AVE 28 E 119TH ST | Owned by City Owned by City | - - - - - - | RS-2 RS-2 B3-2 RS-3 RS-2 B3-1 B3-1 RS-3 B1-1 RS-2 RS-3 | 9 ROSELAND 9 WEST PULLMAN 9 RIVERDALE 9 WEST PULLMAN 9 ROSELAND 9 RIVERDALE 9 RIVERDALE 9 RIVERDALE 9 RIVERDALE 9 RIVERDALE 9 WEST PULLMAN 9 RIVERDALE 9 WEST PULLMAN 9 WEST PULLMAN 9 WEST PULLMAN | Partially Verified Unverified Unverified Partially Verified Partially Verified Unverified Unverified Unverified Unverified Unverified Unverified Unverified Unverified Unverified | | |
| 25-22-319-008-0000 25-10-308-013-0000 25-34-103-013-0000 25-34-312-066-0000 25-34-312-015-0000 25-34-316-019-0000 25-28-203-005-0000 25-27-117-009-0000 25-22-320-019-0000 25-22-310-005-0000 25-22-310-005-0000 | 13420 S CORLISS AVE 11821 S MICHIGAN AVE 21 E 1007TH ST 13330 S DR MARTIN LUTHER KING JR DR 13765 S LEYDEN AVE 13320 S VERNON AVE 13320 S VERNON AVE 215 W 1197TH ST 337 E 1347TH PL 12059 S INDIANA AVE 28 E 1197TH ST 15 E 1137TH PL 1388 E KENSINGTON AVE | Owned by City Owned by City | - - - - - - | RS-2 RS-2 B3-2 RS-3 RS-2 B3-1 B3-1 RS-3 B1-1 RS-2 RS-3 RS-3 B3-2 B3-1 | 9 ROSELAND 9 WEST PULLMAN 9 RIVERDALE 9 WEST PULLMAN 9 ROSELAND 9 RIVERDALE 9 RIVERDALE 9 RIVERDALE 9 RIVERDALE 9 WEST PULLMAN 9 WEST PULLMAN 9 WEST PULLMAN 9 WEST PULLMAN 9 ROSELAND 9 WEST PULLMAN | Partially Verified Unverified Unverified Partially Verified Partially Verified Unverified Unverified Unverified Unverified Unverified Unverified Unverified Unverified Unverified Unverified Unverified Unverified Unverified | | |
| 25-22-319-008-0000 25-10-308-013-0000 25-34-312-013-0000 25-34-312-015-0000 25-34-312-015-0000 25-34-312-015-0000 25-28-203-005-0000 25-28-203-005-0000 25-22-110-005-0000 25-22-210-005-0000 25-22-306-0000 25-22-306-0000 | 13420 S CORLISS AVE 11821 S MICHIGAN AVE 21 E 1007H ST 13330 S DR MARTIN LUTHER KING JR DR 13765 S LEYDEN AVE 13363 S INDIANA AVE 13320 S VERNON AVE 215 W 1197H ST 337 E 134TH PL 12059 S INDIANA AVE 28 E 1197H ST 15 E 1137H PL 388 E KENSINGTON AVE 373 E KENSINGTON AVE | Owned by City | - - - - - - | RS-2 RS-2 B3-2 RS-3 RS-2 B3-1 B3-1 RS-3 B1-1 RS-2 RS-3 RS-3 B3-2 B3-1 B3-1 | 9 ROSELAND 9 WEST PULLMAN 9 RIVERDALE 9 WEST PULLMAN 9 ROSELAND 9 RIVERDALE 9 RIVERDALE 9 RIVERDALE 9 RIVERDALE 9 RIVERDALE 9 WEST PULLMAN 9 RIVERDALE 9 WEST PULLMAN | Partially Verified Unverified Unverified Partially Verified Partially Verified Unverified Partially Verified Partially Verified | | |
| 25-22-319-008-0000 25-10-308-013-0000 25-34-310-30000 25-34-312-015-0000 25-34-312-015-0000 25-34-312-015-0000 25-32-30-005-0000 25-32-30-005-0000 25-22-310-005-0000 25-22-310-015-0000 25-22-310-015-0000 25-22-310-015-0000 25-22-310-0000 25-22-303-067-0000 25-22-303-067-0000 25-09-330-020-0000 | 13420 S CORLISS AVE 11821 S MICHIGAN AVE 21 E 1007H ST 13330 S DR MARTIN LUTHER KING JR DR 13765 S LEYDEN AVE 13635 S INDIANA AVE 13320 S VERNON AVE 215 W 119TH ST 137 E 134TH PL 12059 S INDIANA AVE 28 E 119TH ST 15 E 113TH PL 388 E KENSINGTON AVE 373 E KENSINGTON AVE 10204 S EGGLESTON AVE | Owned by City | - - - - - - | RS-2 RS-2 RS-3 RS-3 RS-3 RS-1 RS-3 RS-3 RS-3 RS-3 RS-3 RS-3 RS-3 RS-3 | 9 ROSELAND 9 WEST PULLMAN 9 RIVERDALE 9 WEST PULLMAN 9 ROSELAND 9 RIVERDALE 9 RIVERDALE 9 RIVERDALE 9 RIVERDALE 9 RIVERDALE 9 RIVERDALE 9 WEST PULLMAN 9 RIVERDALE 9 WEST PULLMAN 9 WEST PULLMAN 9 WEST PULLMAN 9 ROSELAND 9 WEST PULLMAN | Partially Verified Unverified Unverified Partially Verified Partially Verified Unverified Unverified Unverified Unverified Unverified Unverified Unverified Unverified Unverified Unverified Unverified Unverified Unverified Unverified Unverified Unverified Unverified Unverified Unverified Unverified Unverified Unverified Unverified Unverified Unverified Unverified Unverified Unverified Unverified Unverified Unverified Unverified Unverified Unverified Unverified Unverified | | |
| 25-22-319-008-0000 25-10-308-013-0000 25-34-130-013-0000 25-34-312-066-0000 25-34-312-015-0000 25-34-312-015-0000 25-32-3005-0000 25-32-317-009-0000 25-22-310-009-0000 25-22-310-009-0000 25-22-306-07-0000 25-22-306-07-0000 25-22-306-07-0000 25-09-330-0020-0000 25-34-403-050-0000 | 13420 S CORLISS AVE 11821 S MICHIGAN AVE 21 E 1007TH ST 13330 S DR MARTIN LUTHER KING JR DR 13765 S LEYDEN AVE 13320 S VERNON AVE 13320 S VERNON AVE 215 W 1197TH ST 337 E 1347TH PL 12059 S INDIANA AVE 28 E 1197H ST 15 E 1137TH PL 388 E KENSINGTON AVE 373 E KENSINGTON AVE 732 E 134TH PL | Owned by City | - - - - - - | RS-2 RS-2 RS-2 B3-2 RS-3 RS-2 B3-1 RS-3 B1-1 RS-2 RS-3 B3-2 B3-1 RS-3 RS-3 RS-3 RS-3 RS-3 RS-3 RS-3 RS-3 | 9 ROSELAND 9 WEST PULLMAN 9 RIVERDALE 9 WEST PULLMAN 9 ROSELAND 9 RIVERDALE 9 RIVERDALE 9 RIVERDALE 9 RIVERDALE 9 RIVERDALE 9 RIVERDALE 9 WEST PULLMAN 9 WEST PULLMAN 9 WEST PULLMAN 9 ROSELAND 9 WEST PULLMAN | Partially Verified Unverified Unverified Partially Verified Partially Verified Unverified Partially Verified Unverified | | |
| 25-22-319-008-0000 25-10-308-013-0000 25-34-312-013-0000 25-34-312-015-0000 25-34-312-015-0000 25-34-312-015-0000 25-34-305-008-0000 25-32-317-009-0000 25-22-320-019-0000 25-22-310-005-0000 25-22-310-019-0000 25-22-310-019-0000 25-22-310-019-0000 25-32-310-019-0000 25-32-310-019-0000 25-32-306-027-0000 25-33-403-000-00000 25-34-408-006-00000 | 13420 S CORLISS AVE 11821 S MICHIGAN AVE 21 E 1007H ST 13330 S DR MARTIN LUTHER KING JR DR 13765 S LEYDEN AVE 13363 S INDIANA AVE 13320 S VERNON AVE 215 W 1197H ST 337 E 134TH PL 12059 S INDIANA AVE 28 E 1197H ST 15 E 113TH PL 388 E KENSINGTON AVE 373 E KENSINGTON AVE 12024 S EGGLESTON AVE 1232 E 134TH PL 1232 E 134TH PL 1232 E 134TH ST | Owned by City | - - - - - - | RS-2 RS-2 RS-3 RS-3 RS-2 B3-1 RS-3 B1-1 RS-3 RS-3 RS-3 RS-3 RS-3 RS-3 RS-3 RS-3 | 9 ROSELAND 9 WEST PULLMAN 9 RIVERDALE 9 WEST PULLMAN 9 ROSELAND 9 RIVERDALE 9 RIVERDALE 9 RIVERDALE 9 RIVERDALE 9 RIVERDALE 9 WEST PULLMAN 9 RIVERDALE 9 WEST PULLMAN | Partially Verified Unverified Unverified Partially Verified Partially Verified Partially Verified Unverified | | |
| 25-22-319-008-0000 25-10-308-013-0000 25-34-312-013-0000 25-34-312-015-0000 25-34-312-015-0000 25-34-312-015-0000 25-34-305-008-0000 25-22-300-05-0000 25-22-320-019-0000 25-22-320-019-0000 25-22-300-057-0000 25-22-303-067-0000 25-22-303-067-0000 25-32-34-03-050-0000 25-34-403-050-0000 25-34-403-050-0000 25-34-408-005-0000 25-34-408-005-0000 25-34-408-005-0000 | 13420 S CORLISS AVE 11821 S MICHIGAN AVE 21 E 1007TH ST 13330 S DR MARTIN LUTHER KING JR DR 13765 S LEYDEN AVE 13320 S VERNON AVE 13320 S VERNON AVE 215 W 119TH ST 337 E 134TH PL 12059 S INDIANA AVE 28 E 119TH ST 15 E 113TH PL 1388 E KENSINGTON AVE 1373 E KENSINGTON AVE 13204 S EGGLESTON AVE 1321 ATH PL 1323 E 134TH PL 1323 E 134TH PL 1323 E 134TH PL 1324 S CORLISS AVE | Owned by City | - - - - - - | RS-2 RS-2 RS-2 RS-3 RS-3 RS-2 RS-3 RS-1 RS-3 RS-3 RS-3 RS-3 RS-3 RS-3 RS-1 RS-2 RS-2 RS-2 | 9 ROSELAND 9 WEST PULLMAN 9 RIVERDALE 9 WEST PULLMAN 9 ROSELAND 9 RIVERDALE 9 RIVERDALE 9 RIVERDALE 9 RIVERDALE 9 RIVERDALE 9 WEST PULLMAN 9 WASHINGTON HEIGHTS 9 RIVERDALE 9 RIVERDALE | Partially Verified Unverified Unverified Partially Verified Partially Verified Unverified | | |
| 25-22-319-008-0000 25-10-308-013-0000 25-34-312-013-0000 25-34-312-015-0000 25-34-312-015-0000 25-34-312-015-0000 25-34-305-008-0000 25-32-317-009-0000 25-22-320-019-0000 25-22-310-005-0000 25-22-310-019-0000 25-22-310-019-0000 25-22-310-019-0000 25-32-310-019-0000 25-32-310-019-0000 25-32-306-027-0000 25-33-403-000-00000 25-34-408-006-00000 | 13420 S CORLISS AVE 11821 S MICHIGAN AVE 21 E 1007H ST 13330 S DR MARTIN LUTHER KING JR DR 13765 S LEYDEN AVE 13363 S INDIANA AVE 13320 S VERNON AVE 215 W 1197H ST 337 E 134TH PL 12059 S INDIANA AVE 28 E 1197H ST 15 E 113TH PL 388 E KENSINGTON AVE 373 E KENSINGTON AVE 12024 S EGGLESTON AVE 1232 E 134TH PL 1232 E 134TH PL 1232 E 134TH ST | Owned by City | - - - - - - | RS-2 RS-2 RS-3 RS-3 RS-3 RS-1 RS-3 B1-1 RS-3 RS-2 RS-3 RS-3 RS-2 RS-2 RS-2 RS-2 RS-2 | 9 ROSELAND 9 WEST PULLMAN 9 RIVERDALE 9 WEST PULLMAN 9 ROSELAND 9 RIVERDALE 9 RIVERDALE 9 RIVERDALE 9 RIVERDALE 9 RIVERDALE 9 WEST PULLMAN | Partially Verified Unverified Unverified Partially Verified Partially Verified Partially Verified Unverified | | |
| 25-22-319-008-0000 25-10-308-013-0000 25-34-312-013-0000 25-34-312-015-0000 25-34-312-015-0000 25-34-312-015-0000 25-34-305-008-0000 25-22-300-05-0000 25-22-320-019-0000 25-22-320-019-0000 25-22-300-057-0000 25-22-303-067-0000 25-22-303-067-0000 25-32-34-03-050-0000 25-34-403-050-0000 25-34-403-050-0000 25-34-408-005-0000 25-34-408-005-0000 25-34-408-005-0000 | 13420 S CORLISS AVE 11821 S MICHIGAN AVE 21 E 1007TH ST 13330 S DR MARTIN LUTHER KING JR DR 13765 S LEYDEN AVE 13320 S VERNON AVE 13320 S VERNON AVE 215 W 119TH ST 337 E 134TH PL 12059 S INDIANA AVE 28 E 119TH ST 15 E 113TH PL 1388 E KENSINGTON AVE 1373 E KENSINGTON AVE 13204 S EGGLESTON AVE 1321 ATH PL 1323 E 134TH PL 1323 E 134TH PL 1323 E 134TH PL 1324 S CORLISS AVE | Owned by City | - - - - - - | RS-2 RS-2 RS-2 RS-3 RS-3 RS-2 RS-3 RS-1 RS-3 RS-3 RS-3 RS-3 RS-3 RS-3 RS-1 RS-2 RS-2 RS-2 | 9 ROSELAND 9 WEST PULLMAN 9 RIVERDALE 9 WEST PULLMAN 9 ROSELAND 9 RIVERDALE 9 RIVERDALE 9 RIVERDALE 9 RIVERDALE 9 RIVERDALE 9 WEST PULLMAN 9 WASHINGTON HEIGHTS 9 RIVERDALE 9 RIVERDALE | Partially Verified Unverified Unverified Partially Verified Partially Verified Unverified | | |
| 25-22-319-008-0000 25-10-308-013-0000 25-34-130-013-0000 25-34-312-066-0000 25-34-312-015-0000 25-34-312-015-0000 25-38-03-005-0000 25-32-171-7009-0000 25-22-310-005-0000 25-22-310-005-0000 25-22-310-005-0000 25-22-310-005-0000 25-34-408-005-0000 25-34-408-005-0000 25-34-408-005-0000 25-34-408-005-0000 25-34-408-005-0000 | 13420 S CORLISS AVE 11821 S MICHIGAN AVE 21 E 1007TH ST 13330 S DR MARTIN LUTHER KING JR DR 13765 S LEYDEN AVE 13320 S VERNON AVE 13320 S VERNON AVE 215 W 1197TH ST 337 E 1347TH PL 12059 S INDIANA AVE 28 E 1197H ST 15 E 1137TH PL 388 E KENSINGTON AVE 373 E KENSINGTON AVE 732 E 1347TH PL 232 E 1347TH PL 233 E 1347TH ST 34347 S CORLISS AVE 13347 S CORLISS AVE | Owned by City | - - - - - - | RS-2 RS-2 RS-3 RS-3 RS-3 RS-1 RS-3 B1-1 RS-3 RS-2 RS-3 RS-3 RS-2 RS-2 RS-2 RS-2 RS-2 | 9 ROSELAND 9 WEST PULLMAN 9 RIVERDALE 9 WEST PULLMAN 9 ROSELAND 9 RIVERDALE 9 RIVERDALE 9 RIVERDALE 9 RIVERDALE 9 RIVERDALE 9 WEST PULLMAN | Partially Verified Unverified Unverified Partially Verified Partially Verified Partially Verified Unverified | | |
| 25-22-319-008-000 25-10-308-013-0000 25-34-312-013-0000 25-34-312-015-0000 25-34-312-015-0000 25-34-312-015-0000 25-34-305-008-0000 25-32-312-019-0000 25-22-320-019-0000 25-22-310-005-0000 25-22-306-027-0000 25-22-306-027-0000 25-34-408-006-0000 25-34-408-010-0000 25-34-408-010-0000 25-34-408-010-0000 25-34-4108-010-0000 25-34-4108-010-0000 25-34-4108-010-0000 25-34-4108-010-0000 25-34-4108-010-0000 25-34-4108-010-0000 25-34-4108-010-0000 25-34-4108-010-0000 | 13420 S CORUSS AVE 11821 S MICHIGAN AVE 21 E 100TH ST 13330 S DR MARTIN LUTHER KING JR DR 13765 S LEYDEN AVE 13635 S INDIANA AVE 13320 S VERNON AVE 13320 S VERNON AVE 137 E 134TH PL 12059 S INDIANA AVE 28 E 119TH ST 15 E 113TH PL 388 E KENSINGTON AVE 373 E KENSINGTON AVE 10204 S EGGLESTON AVE 10214 S EGGLESTON AVE 1324 T S S S S S S S S S S S S S S S S S S | Owned by City | | RS-2 RS-2 RS-3 RS-3 RS-3 RS-1 B3-1 RS-3 B3-1 RS-3 B3-1 RS-3 RS-3 RS-3 RS-3 RS-3 RS-3 RS-3 RS-3 | 9 ROSELAND 9 WEST PULLMAN 9 RIVERDALE 9 WEST PULLMAN 9 ROSELAND 9 RIVERDALE 9 RIVERDALE 9 RIVERDALE 9 RIVERDALE 9 RIVERDALE 9 WEST PULLMAN 9 RIVERDALE 9 WEST PULLMAN 9 RIVERDALE 9 RIVERDALE 9 RIVERDALE 9 RIVERDALE | Partially Verified Unverified Unverified Partially Verified Partially Verified Partially Verified Unverified | | |
| 25-22-319-008-0000 25-10-308-013-0000 25-34-130-013-0000 25-34-312-015-0000 25-34-312-015-0000 25-34-312-015-0000 25-34-315-005-0000 25-34-305-008-0000 25-22-117-009-0000 25-22-310-007-0000 25-22-310-007-0000 25-22-306-07-0000 25-34-408-005-0000 25-34-408-005-0000 25-34-408-005-0000 25-34-408-005-0000 25-34-408-005-0000 25-34-408-005-0000 25-34-408-005-0000 25-34-408-005-0000 25-34-408-005-0000 25-34-408-005-0000 25-34-408-005-0000 25-34-314-005-0000 25-34-314-005-0000 | 13420 S CORLISS AVE 11821 S MICHIGAN AVE 21 E 1007TH ST 13330 S DR MARTIN LUTHER KING JR DR 13765 S LEYDEN AVE 13320 S VERNON AVE 215 W 1197TH ST 337 E 1347TH PL 12059 S INDIANA AVE 28 E 1197H ST 15 E 1137TH PL 388 E KENSINGTON AVE 373 E KENSINGTON AVE 732 E 1347TH PL 234 S 1347TH ST 13437 S CORLISS AVE 13326 S DR MARTIN LUTHER KING JR DR 35 E ILBTH ST 15752 S DR MARTIN LUTHER KING JR DR 35 E ILBTH ST 15752 S INDIANA AVE 544 E 1347TH PL | Owned by City | | RS-2 RS-2 RS-3 RS-3 RS-3 RS-3 RS-3 RS-3 RS-3 RS-3 | 9 ROSELAND 9 WEST PULLMAN 9 RIVERDALE 9 WEST PULLMAN 9 ROSELAND 9 RIVERDALE 9 RIVERDALE 9 RIVERDALE 9 RIVERDALE 9 RIVERDALE 9 WEST PULLMAN 9 RIVERDALE 9 RIVERDALE 9 RIVERDALE 9 RIVERDALE 9 RIVERDALE 9 WEST PULLMAN 9 WEST PULLMAN | Partially Verified Unverified Unverified Partially Verified Partially Verified Partially Verified Unverified | | |
| 25-22-319-008-0000 25-10-308-013-0000 25-34-312-013-0000 25-34-312-015-0000 25-34-312-015-0000 25-34-312-015-0000 25-34-305-008-0000 25-32-310-0000 25-22-3009-0000 25-22-310-0000 25-22-310-0000 25-22-310-0000 25-22-310-0000 25-34-408-010-0000 25-34-408-010-0000 25-34-408-010-0000 25-34-408-010-0000 25-34-408-010-0000 25-34-408-010-0000 25-34-408-010-0000 25-34-4045-0000 25-34-41045-0000 25-34-4102-00000 25-34-4102-00000 25-34-4102-000000 | 13420 \$ CORUSS AVE 11821 \$ MICHIGAN AVE 21 £ 100TH \$T 13330 \$ DR MARTIN LUTHER KING JR DR 13765 \$ LEYDEN AVE 13635 \$ INDIANA AVE 13320 \$ VERNON AVE 13320 \$ VERNON AVE 215 W 119TH \$T 337 £ 134TH PL 12059 \$ INDIANA AVE 28 £ 119TH \$T 15 £ 113TH PL 388 £ KENSINGTON AVE 373 £ KENSINGTON AVE 10204 \$ EGGLESTON AVE 1324 \$ 134TH PL 13326 \$ DR MARTIN LUTHER KING JR DR 35 £ 118TH \$ T 13437 \$ CORUSS AVE 13326 \$ DR MARTIN LUTHER KING JR DR 35 £ 118TH \$ T 1752 \$ INDIANA AVE 544 £ 134TH PL | Owned by City | | RS-2 RS-2 RS-3 RS-3 RS-3 RS-3 RS-3 RS-3 RS-3 RS-3 | 9 ROSELAND 9 WEST PULLMAN 9 RIVERDALE 9 RIVERDALE 9 WEST PULLMAN 9 ROSELAND 9 RIVERDALE 9 RIVERDALE 9 RIVERDALE 9 RIVERDALE 9 RIVERDALE 9 WEST PULLMAN 9 RIVERDALE 9 WEST PULLMAN 9 RIVERDALE 9 RIVERDALE 9 RIVERDALE 9 RIVERDALE 9 RIVERDALE 9 WEST PULLMAN 9 WEST PULLMAN 9 WEST PULLMAN | Partially Verified Unverified Unverified Partially Verified Partially Verified Partially Verified Unverified | | |
| 25-22-319-008-0000 25-10-308-013-0000 25-34-312-015-0000 25-34-312-015-0000 25-34-312-015-0000 25-34-312-015-0000 25-32-3008-0000 25-22-3008-0000 25-22-300-0000 25-22-300-0000 25-22-300-0000 25-22-300-0000 25-22-300-0000 25-32-30-0000 25-32-30-0000 25-32-30-0000 25-32-30-0000 25-32-30-0000 25-32-30-0000 25-34-408-005-0000 25-34-408-005-0000 25-34-408-005-0000 25-34-314-03-0000 25-32-318-016-0000 25-32-318-016-0000 25-32-318-016-0000 25-33-4102-00000 25-33-4102-00000 25-33-4102-00000 25-33-4102-00000 25-33-4102-000000 25-33-4102-0000000000000000000000000000000000 | 13420 S CORLISS AVE 11821 S MICHIGAN AVE 21 E 1007TH ST 13330 S DR MARTIN LUTHER KING JR DR 13765 S LEYDEN AVE 13320 S VERNON AVE 13320 S VERNON AVE 215 W 119TH ST 337 E 134TH PL 12059 S INDIANA AVE 28 E 119TH ST 15 E 113TH PL 1388 E KENSINGTON AVE 10204 S EGGLESTON AVE 10204 S EGGLESTON AVE 1321 S 134TH PL 1332 S CORLISS AVE 1334T S DR MARTIN LUTHER KING JR DR 135 E 118TH ST 11752 S INDIANA AVE 544 E 134TH PL 13375 PRAIRIE AVE 13375 PRAIRIE AVE | Owned by City | | RS-2 RS-2 RS-3 RS-3 RS-3 RS-1 B3-1 RS-3 B3-1 RS-3 B3-2 B3-1 RS-3 RS-2 RS-2 RS-2 RS-2 RS-2 RS-2 RS-3 RS-3 RS-3 RS-3 RS-3 | 9 ROSELAND 9 WEST PULLMAN 9 RIVERDALE 9 WEST PULLMAN 9 ROSELAND 9 RIVERDALE 9 RIVERDALE 9 RIVERDALE 9 RIVERDALE 9 RIVERDALE 9 WEST PULLMAN 9 RIVERDALE | Partially Verified Unverified Unverified Partially Verified Partially Verified Unverified | | |
| 25-22-319-008-0000 25-10-308-013-00000 25-34-130-013-00000 25-34-312-015-00000 25-34-312-015-00000 25-34-312-015-00000 25-34-315-005-00000 25-34-305-008-00000 25-22-310-0000000 25-22-310-00000000000000000000000000000000 | 13420 S CORLISS AVE 11821 S MICHIGAN AVE 21 E 1007TH ST 13330 S DR MARTIN LUTHER KING JR DR 13765 S LEYDEN AVE 13320 S VERNON AVE 13320 S VERNON AVE 215 W 1197TH ST 337 E 1347TH PL 12059 S INDIANA AVE 28 E 1197TH ST 15 E 1137TH PL 388 E KENSINGTON AVE 373 E KENSINGTON AVE 273 E 1847TH PL 273 E 1347TH PL 274 E 1347TH ST 175 E 137TH PL 275 E 1347TH PL 276 E 1347TH ST 177 E 137 | Owned by City | | RS-2 RS-2 RS-3 RS-3 RS-3 RS-3 RS-3 RS-3 RS-3 RS-3 | 9 ROSELAND 9 WEST PULLMAN 9 RIVERDALE 9 WEST PULLMAN 9 ROSELAND 9 RIVERDALE 9 RIVERDALE 9 RIVERDALE 9 RIVERDALE 9 RIVERDALE 9 WEST PULLMAN 9 RIVERDALE | Partially Verified Unverified Unverified Partially Verified Partially Verified Partially Verified Unverified Partially Verified Unverified Unverified Unverified Partially Verified Unverified Unverified Partially Verified | | |
| 25-22-319-008-000 25-10-308-013-0000 25-34-312-013-0000 25-34-312-015-0000 25-34-312-015-0000 25-34-312-015-0000 25-34-305-008-0000 25-32-310-0000 25-22-3005-0000 25-22-310-0000 25-22-310-0000 25-22-310-0000 25-22-310-0000 25-22-310-0000 25-34-408-010-0000 25-34-408-010-0000 25-34-408-010-0000 25-34-408-010-0000 25-34-408-010-0000 25-34-408-0000 25-34-408-0000 25-34-408-00000 25-34-408-00000 25-34-408-00000 25-34-408-00000 25-34-408-00000 25-34-308-000000 25-34-308-00000000000000000000000000000000 | 13420 \$ CORLISS AVE 11821 \$ MICHIGAN AVE 21 £ 100TH ST 13330 \$ DR MARTIN LUTHER KING JR DR 13765 \$ LEYDEN AVE 13320 \$ VERNON AVE 13320 \$ VERNON AVE 13320 \$ VERNON AVE 13320 \$ VERNON AVE 13320 \$ ISDIANA AVE 134TH PL 12059 \$ INDIANA AVE 28 £ 119TH ST 15 £ 113TH PL 388 £ KENSINGTON AVE 10204 \$ EGGLESTON AVE 10204 \$ EGGLESTON AVE 1326 \$ SOR MARTIN LUTHER KING JR DR 35 £ 118TH ST 13437 \$ CORLISS AVE 13326 \$ DR MARTIN LUTHER KING JR DR 35 £ 118TH ST 11752 \$ INDIANA AVE 544 £ 134TH PL 13337 \$ PRAIRIE AVE 13408 \$ MARYLAND AVE 13408 \$ MARYLAND AVE | Owned by City | | RS-2 RS-2 RS-3 RS-3 RS-3 RS-3 RS-3 RS-3 RS-3 RS-3 | 9 ROSELAND 9 WEST PULLMAN 9 RIVERDALE 9 WEST PULLMAN 9 ROSELAND 9 RIVERDALE 9 RIVERDALE 9 RIVERDALE 9 RIVERDALE 9 RIVERDALE 9 RIVERDALE 9 WEST PULLMAN 9 WIFFORALE 9 RIVERDALE | Partially Verified Unverified Unverified Partially Verified Partially Verified Partially Verified Partially Verified Unverified | | |
| 25-22-319-008-0000 25-10-308-013-0000 25-34-312-015-0000 25-34-312-015-0000 25-34-312-015-0000 25-34-312-015-0000 25-34-305-008-0000 25-27-117-009-0000 25-22-300-019-0000 25-22-300-0000 25-22-300-0000 25-22-300-0000 25-34-408-005-0000 25-34-408-005-0000 25-34-408-005-0000 25-34-408-005-0000 25-34-408-005-0000 25-34-408-005-0000 25-34-408-005-0000 25-34-314-015-0000 25-34-314-015-0000 25-34-314-015-0000 25-34-314-015-0000 25-34-314-015-0000 25-34-315-015-0000 25-34-315-015-0000 25-34-315-015-0000 25-34-315-015-0000 25-34-315-015-0000 25-34-315-015-0000 25-34-315-015-0000 25-34-315-015-0000 25-34-315-015-0000 25-34-315-015-0000 25-34-315-015-0000 25-34-315-015-0000 25-34-315-015-0000 25-34-315-015-0000 25-34-315-015-0000 | 13420 S CORLISS AVE 11821 S MICHIGAN AVE 21 E 1007TH ST 13330 S DR MARTIN LUTHER KING JR DR 13765 S LEYDEN AVE 13320 S VERNON AVE 13320 S VERNON AVE 215 W 1197H ST 337 E 134TH PL 12059 S INDIANA AVE 28 E 1197H ST 15 E 1137H PL 1388 E KENSINGTON AVE 10204 S EGGLESTON AVE 10204 S EGGLESTON AVE 1321 S 134TH PL 1332 S CORLISS AVE 13347 S CORLISS AVE 13347 S TORLISS AVE 13347 S TORLISS AVE 13348 S DR MARTIN LUTHER KING JR DR 135 E 1187H ST 11752 S INDIANA AVE 544 E 134TH PL 13337 S PRAIRIE AVE 13408 S MARYLAND AVE 209 W 1197H ST 13430 S MARYLAND AVE 219 W 1197H ST | Owned by City | | RS-2 RS-2 RS-3 RS-3 RS-3 RS-1 B3-1 RS-3 B3-1 RS-2 RS-3 B3-1 RS-2 RS-2 RS-2 RS-2 RS-2 RS-2 RS-3 RS-3 RS-3 RS-3 RS-3 RS-3 RS-3 RS-2 RS-2 RS-3 RS-2 RS-3 RS-2 RS-3 RS-2 RS-3 RS-2 RS-3 RS-2 RS-3 RS-2 RS-3 RS-2 RS-3 RS-2 RS-3 RS-2 RS-3 RS-2 RS-3 RS-2 RS-3 RS-2 RS-3 RS-2 RS-3 RS-2 RS-3 RS-3 RS-2 RS-3 RS-3 RS-2 RS-3 RS-3 RS-2 RS-3 RS-3 RS-2 RS-3 RS-3 RS-2 RS-2 RS-2 RS-2 RS-2 RS-2 RS-2 RS-3 RS-2 RS-2 RS-2 RS-2 RS-2 RS-2 RS-2 RS-2 | 9 ROSELAND 9 WEST PULLMAN 9 RIVERDALE 9 WEST PULLMAN 9 ROSELAND 9 RIVERDALE 9 RIVERDALE 9 RIVERDALE 9 RIVERDALE 9 RIVERDALE 9 RIVERDALE 9 WEST PULLMAN 9 RIVERDALE 9 WEST PULLMAN 9 RIVERDALE 9 WEST PULLMAN | Partially Verified Unverified Unverified Partially Verified Partially Verified Unverified | | |
| 25-22-319-008-0000 25-10-308-013-0000 25-34-130-013-0000 25-34-312-015-0000 25-34-312-015-0000 25-34-312-015-0000 25-34-312-015-0000 25-34-305-008-0000 25-32-310-0000 25-22-310-0000 25-22-310-0000 25-22-310-0000 25-34-408-005-0000 25-34-408-005-0000 25-34-408-015-0000 25-34-408-015-0000 25-34-408-015-0000 25-34-408-015-0000 25-34-408-015-0000 25-34-408-015-0000 25-34-408-015-0000 25-34-310-0000 25-34-310-0000 25-34-310-0000 25-34-310-0000 25-34-310-0000 25-34-310-0000 25-34-310-0000 25-34-310-0000 25-34-310-0000 25-34-310-0000 25-34-310-0000 25-34-310-00000 25-34-310-00000 25-38-310-00000 25-38-310-00000 25-38-310-00000 25-38-310-00000 | 13420 S CORLISS AVE 11821 S MICHIGAN AVE 21 E 1007TH ST 13330 S DR MARTIN LUTHER KING JR DR 13765 S LEYDEN AVE 13320 S VERNON AVE 215 W 1197TH ST 337 E 1347TH PL 12059 S INDIANA AVE 28 E 1197TH ST 15 E 1137TH PL 1388 E KENSINGTON AVE 273 E KENSINGTON AVE 273 E KENSINGTON AVE 273 E 1347TH PL 273 E 1347TH PL 274 E 1347TH ST 275 E 1347TH PL 275 E 1347TH ST 277 E 1347TH ST 278 E 1347 | Owned by City | | RS-2 RS-2 RS-2 RS-3 RS-3 RS-3 RS-3 RS-3 RS-3 RS-3 RS-3 | 9 ROSELAND 9 WEST PULLMAN 9 RIVERDALE 9 WEST PULLMAN 9 ROSELAND 9 RIVERDALE 9 RIVERDALE 9 RIVERDALE 9 RIVERDALE 9 RIVERDALE 9 RIVERDALE 9 WEST PULLMAN 9 RIVERDALE | Partially Verified Unverified Unverified Partially Verified Partially Verified Partially Verified Unverified | | |
| 25-22-319-008-000 25-10-308-013-0000 25-34-312-013-0000 25-34-312-015-0000 25-34-312-015-0000 25-34-312-015-0000 25-34-305-008-0000 25-32-310-0000 25-22-3009-0000 25-22-310-0000 25-22-310-0000 25-22-310-0000 25-22-310-0000 25-22-310-0000 25-34-408-010-0000 25-34-408-010-0000 25-34-408-010-0000 25-34-408-010-0000 25-34-408-0000 25-34-408-0000 25-34-408-0000 25-34-408-0000 25-34-408-0000 25-34-408-0000 25-34-408-0000 25-34-308-0000 25-34-308-0000 25-34-308-00000 25-34-308-00000 25-34-308-00000 25-34-308-000000 25-34-308-00000000000000000000000000000000 | 13420 \$ CORLISS AVE 11821 \$ MICHIGAN AVE 21 £ 10071 \$ T 13330 \$ DR MARTIN LUTHER KING JR DR 13765 \$ LEYDEN AVE 13320 \$ VERNON AVE 13320 \$ VERNON AVE 13320 \$ VERNON AVE 13320 \$ VERNON AVE 13320 \$ SINDIANA AVE 1341H PL 12059 \$ INDIANA AVE 28 £ 11971 \$ T 15 £ 11371 PL 388 £ KENSINGTON AVE 10204 \$ EGGLESTON AVE 10204 \$ EGGLESTON AVE 1324 \$ EASTH PL 13437 \$ CORLISS AVE 13347 \$ PL 13471 \$ PL 13437 \$ SORLISS AVE 13326 \$ DR MARTIN LUTHER KING JR DR 35 £ 11871 \$ T 1752 \$ INDIANA AVE 54 \$ EASTH ST 13430 \$ PRAIRIE AVE 13408 \$ MARYLAND AVE 219 W 11971 \$ T 13429 \$ EVANS AVE 13421 \$ EVANS AVE 13421 \$ EVANS AVE 13421 \$ EVANS AVE 13423 \$ EVANS AVE | Owned by City | | RS-2 RS-2 RS-3 RS-3 RS-3 RS-3 RS-3 RS-3 RS-3 RS-3 | 9 ROSELAND 9 WEST PULLMAN 9 RIVERDALE 9 WEST PULLMAN 9 ROSELAND 9 RIVERDALE 9 RIVERDALE 9 RIVERDALE 9 RIVERDALE 9 RIVERDALE 9 RIVERDALE 9 WEST PULLMAN 9 RIVERDALE 9 WEST PULLMAN | Partially Verified Unverified Unverified Partially Verified Partially Verified Partially Verified Partially Verified Unverified | | |
| 25-22-319-008-0000 25-30-308-013-0000 25-34-312-015-0000 25-34-312-066-0000 25-34-312-015-0000 25-34-312-015-0000 25-34-305-008-0000 25-27-117-009-0000 25-22-300-019-0000 25-22-300-0000 25-22-300-0000 25-22-300-0000 25-22-300-0000 25-34-408-005-0000 25-34-408-005-0000 25-34-408-005-0000 25-34-408-005-0000 25-34-408-005-0000 25-34-406-010-0000 25-34-314-02-0000 25-34-314-02-0000 25-34-314-02-0000 25-34-310-0000 25-34-406-015-0000 25-34-406-015-0000 25-34-406-015-0000 25-34-406-015-0000 25-34-406-015-0000 25-34-406-015-0000 25-34-310-0000 25-34-310-0000 25-34-406-015-0000 25-38-30-010-0000 25-38-30-010-0000 25-38-408-005-0000 25-38-408-005-0000 25-38-408-005-0000 | 13420 S CORLISS AVE 11821 S MICHIGAN AVE 21 E 1007TH ST 13330 S DR MARTIN LUTHER KING JR DR 13765 S LEYDEN AVE 13320 S VERNON AVE 13320 S VERNON AVE 215 W 1197H ST 337 E 134TH PL 12059 S INDIANA AVE 28 E 1197H ST 15 E 1137H PL 1388 E KENSINGTON AVE 10204 S EGGLESTON AVE 10204 S EGGLESTON AVE 1321 S 134TH PL 1332 S CORLISS AVE 13347 S CORLISS AVE 13347 S TORLISS AVE 13348 S DR MARTIN LUTHER KING JR DR 135 E 1187H ST 11752 S INDIANA AVE 544 E 134TH PL 13337 S PRAIRIE AVE 13408 S MARYLAND AVE 209 W 1197H ST 13409 S EVANS AVE 13431 S MARYLAND AVE 219 W 1197H ST 13439 S EVANS AVE 13431 S MARYLAND AVE | Owned by City | | RS-2 RS-2 RS-3 RS-3 RS-3 RS-3 RS-1 RS-3 RS-3 RS-3 RS-2 RS-2 RS-2 RS-2 RS-2 RS-3 RS-3 RS-3 RS-3 RS-3 RS-3 RS-3 RS-2 RS-2 RS-2 RS-2 RS-2 RS-2 RS-3 RS-3 RS-3 RS-3 RS-3 RS-3 RS-3 RS-3 | 9 ROSELAND 9 WEST PULLMAN 9 RIVERDALE 9 WEST PULLMAN 9 ROSELAND 9 RIVERDALE 9 RIVERDALE 9 RIVERDALE 9 RIVERDALE 9 RIVERDALE 9 WEST PULLMAN 9 RIVERDALE 9 WEST PULLMAN 9 RIVERDALE | Partially Verified Unverified Unverified Partially Verified Partially Verified Unverified | | |
| 25-22-319-008-0000 25-10-308-013-0000 25-34-103-013-0000 25-34-312-015-0000 25-34-312-015-0000 25-34-312-015-0000 25-34-312-015-0000 25-32-305-0000 25-32-305-0000 25-22-300-0000 25-22-30-019-0000 25-22-30-067-0000 25-22-30-067-0000 25-32-30-067-0000 25-34-403-050-0000 25-34-408-010-0000 25-34-408-010-0000 25-34-408-010-0000 25-34-408-010-0000 25-34-408-010-0000 25-34-408-010-0000 25-34-408-010-0000 25-34-30-00000 25-34-30-00000 25-34-30-000000 25-34-30-00000 25-34-30-00000 25-34-30-00000 25-34-30-00000 25-34-30-00000 25-34-30-000000 25-34-30-000000 25-34-30-00000000000000000000000000000000 | 13420 S CORLISS AVE 11821 S MICHIGAN AVE 21 E 1007TH ST 13330 S DR MARTIN LUTHER KING JR DR 13765 S LEYDEN AVE 13320 S VERNON AVE 215 W 1197TH ST 337 E 1347TH PL 12059 S INDIANA AVE 28 E 1197TH ST 15 E 1137TH PL 12059 S INDIANA AVE 28 E 1197TH ST 15 E 1137TH PL 288 E KENSINGTON AVE 273 E KENSINGTON AVE 273 E 1847TH PL 273 E 1347TH ST 273 E VENSINGTON AVE 274 E 1347TH ST 1752 S INDIANA AVE 275 E 1347TH ST 13475 S DR MARTIN LUTHER KING JR DR 35 E 1187TH ST 11752 S INDIANA AVE 274 E 1347TH ST 13475 S PRAIRIE AVE 13347 S PRAIRIE AVE 13478 S MARYLAND AVE 209 W 1197TH ST 13429 S EVANS AVE 13431 S MARYLAND AVE | Owned by City | | RS-2 RS-2 RS-2 RS-3 RS-3 RS-3 RS-3 RS-3 RS-3 RS-3 RS-3 | 9 ROSELAND 9 WEST PULLMAN 9 RIVERDALE 9 WEST PULLMAN 9 ROSELAND 9 RIVERDALE 9 RIVERDALE 9 RIVERDALE 9 RIVERDALE 9 RIVERDALE 9 RIVERDALE 9 WEST PULLMAN 9 RIVERDALE 9 WEST PULLMAN 9 RIVERDALE 9 RIVERDALE 9 RIVERDALE 9 RIVERDALE 9 RIVERDALE 9 RIVERDALE | Partially Verified Unverified Unverified Partially Verified Partially Verified Partially Verified Unverified | | |
| 25-22-319-008-0000 25-31-308-013-0000 25-34-312-066-0000 25-34-312-066-0000 25-34-312-065-0000 25-34-312-065-0000 25-32-308-008-0000 25-27-117-009-0000 25-22-309-009-0000 25-22-309-009-0000 25-22-309-009-0000 25-22-309-009-0000 25-22-308-009-0000 25-34-409-009-0000 25-34-408-006-0000 25-34-408-006-0000 25-34-408-006-0000 25-34-314-012-0000 25-34-314-026-0000 25-34-314-026-0000 25-34-408-006-0000 25-34-408-006-0000 25-34-408-008-0000 25-34-408-008-0000 25-34-408-008-0000 25-34-408-008-0000 25-34-408-008-0000 25-34-408-008-0000 25-34-408-008-0000 25-34-408-008-0000 25-34-408-008-0000 25-34-408-008-0000 25-34-408-008-0000 25-34-408-008-0000 25-34-408-008-0000 25-34-408-008-0000 25-34-408-058-0000 25-34-408-058-0000 25-34-408-058-0000 25-34-408-058-0000 25-34-408-058-0000 25-34-408-058-0000 25-34-408-058-0000 25-34-408-058-0000 25-34-408-058-0000 | 13420 \$ CORLISS AVE 11821 \$ MICHIGAN AVE 21 £ 1007H \$T 13330 \$ DR MARTIN LUTHER KING JR DR 13765 \$ LEYDEN AVE 13320 \$ VERNON AVE 13320 \$ VERNON AVE 13320 \$ VERNON AVE 13320 \$ VERNON AVE 1337 £ 134TH PL 12059 \$ INDIANA AVE 28 £ 119TH \$T 15 £ 113TH PL 388 £ KENSINGTON AVE 10204 \$ EGGLESTON AVE 10204 \$ EGGLESTON AVE 1324 \$ EASTH PL 1337 \$ CORLISS AVE 13375 \$ DR MARTIN LUTHER KING JR DR 35 £ 118TH PL 13375 \$ DR MARTIN LUTHER KING JR DR 35 £ 118TH ST 1752 \$ INDIANA AVE 544 £ 134TH PL 13337 \$ PRAIRIE AVE 13408 \$ MARYLAND AVE 209 W 119TH \$T 13430 \$ MARYLAND AVE 219 W 119TH \$T 13429 \$ EVANS AVE 13431 \$ MARYLAND AVE 604 £ 134TH PL 10111 \$ MICHIGAN AVE 604 £ 134TH PL 10111 \$ MICHIGAN AVE | Owned by City | | RS-2 RS-2 RS-3 RS-3 RS-3 RS-2 RS-3 RS-3 RS-3 RS-3 RS-3 RS-3 RS-3 RS-2 RS-2 RS-2 RS-2 RS-2 RS-2 RS-2 RS-2 | 9 ROSELAND 9 WEST PULLMAN 9 RIVERDALE 9 WEST PULLMAN 9 ROSELAND 9 RIVERDALE 9 RIVERDALE 9 RIVERDALE 9 RIVERDALE 9 RIVERDALE 9 WEST PULLMAN 9 RIVERDALE 9 WEST PULLMAN 9 RIVERDALE 9 WEST PULLMAN 9 RIVERDALE 9 RIVERDALE 9 WEST PULLMAN 9 RIVERDALE 9 RIVERDALE 9 RIVERDALE 9 RIVERDALE 9 RIVERDALE | Partially Verified Unverified Unverified Partially Verified Partially Verified Unverified | | |
| 25-22-319-008-0000 25-10-308-013-0000 25-34-103-013-0000 25-34-312-015-0000 25-34-312-015-0000 25-34-312-015-0000 25-34-312-015-0000 25-32-305-0000 25-32-305-0000 25-22-300-0000 25-22-30-019-0000 25-22-30-067-0000 25-22-30-067-0000 25-32-30-067-0000 25-34-403-050-0000 25-34-408-010-0000 25-34-408-010-0000 25-34-408-010-0000 25-34-408-010-0000 25-34-408-010-0000 25-34-408-010-0000 25-34-408-010-0000 25-34-30-00000 25-34-30-00000 25-34-30-000000 25-34-30-00000 25-34-30-00000 25-34-30-00000 25-34-30-00000 25-34-30-00000 25-34-30-000000 25-34-30-000000 25-34-30-00000000000000000000000000000000 | 13420 S CORLISS AVE 11821 S MICHIGAN AVE 21 E 1007TH ST 13330 S DR MARTIN LUTHER KING JR DR 13765 S LEYDEN AVE 13320 S VERNON AVE 215 W 1197TH ST 337 E 1347TH PL 12059 S INDIANA AVE 28 E 1197TH ST 15 E 1137TH PL 12059 S INDIANA AVE 28 E 1197TH ST 15 E 1137TH PL 288 E KENSINGTON AVE 273 E KENSINGTON AVE 273 E 1847TH PL 273 E 1347TH ST 273 E VENSINGTON AVE 274 E 1347TH ST 1752 S INDIANA AVE 275 E 1347TH ST 13475 S DR MARTIN LUTHER KING JR DR 35 E 1187TH ST 11752 S INDIANA AVE 274 E 1347TH ST 13475 S PRAIRIE AVE 13347 S PRAIRIE AVE 13478 S MARYLAND AVE 209 W 1197TH ST 13429 S EVANS AVE 13431 S MARYLAND AVE | Owned by City | | RS-2 RS-2 RS-2 RS-3 RS-3 RS-3 RS-3 RS-3 RS-3 RS-3 RS-3 | 9 ROSELAND 9 WEST PULLMAN 9 RIVERDALE 9 WEST PULLMAN 9 ROSELAND 9 RIVERDALE 9 RIVERDALE 9 RIVERDALE 9 RIVERDALE 9 RIVERDALE 9 RIVERDALE 9 WEST PULLMAN 9 RIVERDALE 9 WEST PULLMAN 9 RIVERDALE 9 RIVERDALE 9 RIVERDALE 9 RIVERDALE 9 RIVERDALE 9 RIVERDALE | Partially Verified Unverified Unverified Partially Verified Partially Verified Partially Verified Unverified | | |

| 25-34-302-007-0000 | 427 E 134TH ST | Owned by City | - | M1-1 | 9 RIVERDALE | Unverified | - |
|------------------------------------------------------------------------------------------------------------------------------------------------------------------------------------------------------------------------------------------------------------------------------------------------------------------------------------------------------------------------------------------------------------------------------------------------------------------------------------------------------------------------------------------------------------------------------------------------------------------------------------------------------------------------------------------------------------------------------------------------------------------------------------------------------------------------------------------------------------------------------------------------------------------------------------------------------------------------------------------------------------------------------------------------------------------------------------------------------------------------------------------------------------------------------------------------------------------------------------------------------------------------------------------------------------------------------------------------------------------------------------------------|--------------------------------------------------------------------------------------------------------------------------------------------------------------------------------------------------------------------------------------------------------------------------------------------------------------------------------------------------------------------------------------------------------------------------------------------------------------------------------------------------------------------------------------------------------------------------------------------------------------------------------------------------------------------------------------------------------------------------------------------------------------------------------------------------------------------------------------------------------------------------------------------------------------------------------------------------------------------------------------------------------------------------------------------------------------------------------------------------------------------------------------------------------------------------------------------------------------------------------------------------------------------------------------------------------------------------------------------------------------------------------------------------------------------------------------------------------------------------------------------------------------------------------------------------------------------------------------------------------------------------------------------------------------------------------------------------------------------------------------------------------------------------------------------------------------------------------------------------------------------------------------------------------------------------------------------------------------------------------------------------------------------------------------------------------------------------------------------------------------------------------|--------------------------------------------------------------------------------------------------------------------------------------------------------------------------------------------------------------------------------------------------------------------------------------------------------------------------------------------------------------------------------------------------------------------------------------------------------------------------------------------------------------------------------------------------------------------------------------------------------------------------------------------------------------------------------------------------------------------------------------------------------------------------------------------------------------------------------------------------------------------------------------------------------------------------------------------------------------------------------------------------------------------------------------------------------------------------------------------------------------------------------------------------------------------------------------------------------------------------------------------------------------------------------------------------------------------------------------------------------------------------------------------------------------------------------------------------------------------------------------------------------------------------------------------------------------------------------------------------------------------------------------------------------------------------------------------------------------------------------------------------------------------------------------------------------------------------------------------------------------------------------------------------------------------------------------------------------------------------------------------------------------------------------------------------------------------------------------------------------------------------------|-----------------------|----------------------------------------------------------------------------------------------------------------------------------------------------------------------------------------------------------------------------------------------------------------------------------------------------------------------------------------------------------------------------------------------------------------------------------------------------------------------------------------------------------------------------------------------------------------------------------------------------------------------------------------------------------------------------------------------------------------------------------------------------------------------------------------------------------------------------------------------------------------------------------------------------------------------------------------------------------------------------------------------------------------------------------|------------------------------------------------------------------------------------------------------------------------------------------------------------------------------------------------------------------------------------------------------------------------------------------------------------------------------------------------------------------------------------------------------------------------------------------------------------------------------------------------------------------------------------------------------------------------------------------------------------------------------------------------------------------------------------------------------------------------------------------------------------------------------------------------------------------------------------------------------------------------------------------------------------------------------------------------------------------------------------------------------------------------------------------------------------------------------------------------------------------------------------------------------------------------------------------------------------------------------------------------------------------------------------------------------------------------------------------------------------------------------------------------|------------------------------------------------------------------------------------------------------------------------------------------------------------------------------------------------------------------------------------------------------------------------------------------------------------------------------------------------------------------------------------------------------------------------------------------------------------------------------------------------------------------------------------------------------------------------------------------------------------------------------------------------------------------------------------------------------------------------------------------------------------------------------------------------------------------------------------------------------------------------------------------------------------------------------------------------------------------------------------------------------------------------------------------------------------------------------------------------------------------------------------------------------------------------------------------------------|--------------------------|
| 25-15-309-020-0000 25-34-408-014-0000 | 10810 S MICHIGAN AVE 955 E 134TH ST | Owned by City Owned by City | - | B3-2 RS-2 | 9 ROSELAND 9 RIVERDALE | Partially Verified Unverified | - |
| 25-15-203-012-0000 | 563 E 103RD ST | Owned by City | - | B3-1 | 9 ROSELAND | Unverified | |
| 25-34-103-031-0000 | 13306 S DR MARTIN LUTHER KING JR DR | Owned by City | _ | RS-2 | 9 RIVERDALE | Partially Verified | - |
| 25-22-119-004-0000 | 11443 S MICHIGAN AVE | Owned by City | - | B3-2 | 9 ROSELAND | Unverified | - |
| 25-34-300-028-0000 | 243 E 134TH ST | Owned by City | - | RS-2 | 9 RIVERDALE | Unverified | - |
| 25-15-318-010-0000 | 10923 S MICHIGAN AVE | Owned by City | - | B3-2 | 9 ROSELAND | Unverified | = = |
| 25-22-317-012-0000 | 11731 S CALUMET AVE | Owned by City | - | RS-3 | 9 WEST PULLMAN | Unverified | - |
| 25-34-302-017-0000 | 411 E 134TH ST | Owned by City | - | M1-1 | 9 RIVERDALE | Unverified | - |
| 25-34-403-009-0000 | 637 E 134TH ST | Owned by City | - | RS-2 | 9 RIVERDALE | Unverified | - |
| 25-22-321-020-0000 | 143 E 118TH PL | Owned by City | - | RS-3 | 9 WEST PULLMAN | Unverified | - |
| 25-27-112-014-0000 | 12010 S CALUMET AVE | Owned by City | - | RS-3 | 9 WEST PULLMAN | Unverified | - |
| 25-34-407-001-0000 | 13401 S MARYLAND AVE | Owned by City | - | RS-2 | 9 RIVERDALE | Unverified | - |
| 25-34-308-012-0000 | 237 E 135TH PL | Owned by City | - | RS-2 | 9 RIVERDALE | Unverified | - |
| 25-34-403-038-0000 | 648 E 134TH PL | Owned by City | - | RS-2 B3-2 | 9 RIVERDALE | Unverified Unverified | - |
| 25-15-310-012-0000 25-34-403-057-0000 | 10837 S MICHIGAN AVE 608 E 134TH PL | Owned by City | - | RS-2 | 9 ROSELAND 9 RIVERDALE | Unverified | - |
| 25-34-314-024-0000 | 540 E 134TH PL | Owned by City Owned by City | | M1-1 | 9 RIVERDALE | Unverified | |
| 25-34-404-004-0000 | 13413 S EVANS AVE | Owned by City | _ | RS-2 | 9 RIVERDALE | Unverified | |
| 25-22-313-007-0000 | 11757 S STATE ST | Owned by City | _ | RM-5 | 9 WEST PULLMAN | Unverified | _ |
| 25-34-406-019-0000 | 13424 S MARYLAND AVE | Owned by City | - | RS-2 | 9 RIVERDALE | Unverified | _ |
| 25-28-203-001-0000 | 225 W 119TH ST | Owned by City | - | B1-1 | 9 WEST PULLMAN | Unverified | |
| 25-03-422-016-0000 | 9347 S LYON AVE | Owned by City | - | RS-3 | 9 CHATHAM | Unverified | - |
| 25-15-301-034-0000 | 38 E 108TH ST | Owned by City | - | RS-3 | 9 ROSELAND | Unverified | - |
| 25-27-112-015-0000 | 12014 S CALUMET AVE | Owned by City | - | RS-3 | 9 WEST PULLMAN | Unverified | - |
| 25-34-406-016-0000 | 13412 S MARYLAND AVE | Owned by City | - | RS-2 | 9 RIVERDALE | Unverified | = = |
| 25-34-407-009-0000 | 13429 S MARYLAND AVE | Owned by City | - | RS-2 | 9 RIVERDALE | Unverified | - |
| 25-15-318-044-0000 | 10937 S MICHIGAN AVE | Owned by City | - | B3-2 | 9 ROSELAND | Unverified | - |
| 25-34-305-006-0000 | 327 E 134TH PL | Owned by City | - | RS-2 | 9 RIVERDALE | Unverified | - |
| 25-15-321-018-0000 25-34-314-027-0000 | 11036 S WABASH AVE 549 E 134TH ST | Owned by City | - | B3-2 M1-1 | 9 ROSELAND 9 RIVERDALE | Unverified Unverified | - |
| | | Owned by City | - | | | Unverified | - |
| 25-34-404-013-0000 25-27-107-015-0000 | 13412 S CORLISS AVE 355 E 119TH PL | Owned by City Owned by City | - | RS-2 RS-3 | 9 RIVERDALE 9 WEST PULLMAN | Unverified | - |
| 25-27-107-015-0000 | 644 E 134TH PL | Owned by City | - | RS-2 | 9 RIVERDALE | Unverified | - |
| 25-28-204-023-0000 | 11914 S LA SALLE ST | Owned by City | _ | RS-3 | 9 WEST PULLMAN | Unverified | |
| 25-09-427-039-0000 | 142 W 103RD ST | Owned by City | - | B3-1 | 9 ROSELAND | Unverified | _ |
| 25-28-223-009-0000 | 12131 S LAFAYETTE AVE | Owned by City | - | RS-2 | 9 WEST PULLMAN | Partially Verified | _ |
| 25-15-320-013-0000 | 38 E 110TH PL | Owned by City | - | B3-2 | 9 ROSELAND | Unverified | - |
| 25-27-109-024-0000 | 12000 S MICHIGAN AVE | Owned by City | - | B3-1 | 9 WEST PULLMAN | Unverified | |
| 25-15-203-033-0000 | 631 E 103RD ST | Owned by City | - | B3-1 | 9 ROSELAND | Unverified | |
| 25-34-406-011-0000 | 13441 S CORLISS AVE | Owned by City | - | RS-2 | 9 RIVERDALE | Unverified | - |
| 25-34-408-002-0000 | 907 E 134TH ST | Owned by City | - | RS-2 | 9 RIVERDALE | Partially Verified | - |
| 25-34-101-006-0000 | 13327 S INDIANA AVE | Owned by City | - | RS-2 | 9 RIVERDALE | Unverified | - |
| 26-05-108-041-0000 | 3252 E 91ST ST | Owned by City | - | RS-2 | 10 SOUTH CHICAGO | Unverified | - |
| 26-06-209-021-0000 | 8849 S EXCHANGE AVE | Owned by City | Y | RT-4 | 10 SOUTH CHICAGO | Partially Verified | - |
| 25-12-442-041-0000 | 10452 S HOXIE AVE | Owned by City | Υ | RS-3 | 10 SOUTH DEERING | Partially Verified | 7/0/2002 |
| 26-07-161-013-0000 | 10029 S COMMERCIAL AVE | Owned by City Owned by City | - | RS-2 | 10 SOUTH DEERING | Verified | 7/9/2002 - |
| | Q272 S RRANDON AVE | | | | 10 SOLITH CHICAGO | | |
| 26-06-419-027-0000 26-05-105-044-0000 | 9372 S BRANDON AVE 3320 F 90TH ST | | - | RS-2 RS-2 | 10 SOUTH CHICAGO | Partially Verified Verified | 6/3/2002 - |
| 26-05-105-044-0000 | 3320 E 90TH ST | Owned by City | - | RS-2 | 10 SOUTH CHICAGO | Verified | 6/3/2002 - 7/9/2002 - |
| 26-05-105-044-0000 26-07-161-016-0000 | 3320 E 90TH ST 10037 S COMMERCIAL AVE | Owned by City Owned by City | - | RS-2 RS-2 | 10 SOUTH CHICAGO 10 SOUTH DEERING | Verified Verified | 7/9/2002 - |
| 26-05-105-044-0000 | 3320 E 90TH ST | Owned by City Owned by City Owned by City | - - - | RS-2 | 10 SOUTH CHICAGO | Verified | |
| 26-05-105-044-0000 26-07-161-016-0000 26-05-113-011-0000 | 3320 E 90TH ST 10037 S COMMERCIAL AVE 3329 E 91ST ST | Owned by City Owned by City | - | RS-2 RS-2 RS-2 | 10 SOUTH CHICAGO 10 SOUTH DEERING 10 SOUTH CHICAGO | Verified Verified Partially Verified | 7/9/2002 - |
| 26-05-105-044-0000 26-07-161-016-0000 26-05-113-011-0000 21-31-422-035-0000 | 3320 E 90TH ST 10037 S COMMERCIAL AVE 3329 E 91ST ST 2810 E 87TH ST | Owned by City Owned by City Owned by City Owned by City | - | RS-2 RS-2 RS-2 B3-2 | 10 SOUTH CHICAGO 10 SOUTH DEERING 10 SOUTH CHICAGO 10 SOUTH CHICAGO | Verified Verified Partially Verified Unverified | 7/9/2002 - |
| 26-05-105-044-0000 26-07-161-016-0000 26-05-113-011-0000 21-31-422-035-0000 21-31-422-038-0000 | 3320 E 90TH ST 10037 S COMMERCIAL AVE 3329 E 91ST ST 2810 E 87TH ST 2818 E 87TH ST | Owned by City Owned by City Owned by City Owned by City Owned by City | - - - - - | RS-2 RS-2 RS-2 B3-2 B3-2 | 10 SOUTH CHICAGO 10 SOUTH DEERING 10 SOUTH CHICAGO 10 SOUTH CHICAGO 10 SOUTH CHICAGO | Verified Verified Partially Verified Unverified Unverified | 7/9/2002 - |
| 26-05-105-044-0000 26-07-161-016-0000 26-05-113-011-0000 21-31-422-035-0000 21-31-422-038-0000 26-06-225-012-0000 26-06-225-017-0000 26-06-225-024-0000 | 3320 E 90TH ST 10037 S COMMERCIAL AVE 3329 E 91ST ST 2810 E 87TH ST 2818 E 87TH ST 9004 S BALTIMORE AVE 9114 S BALTIMORE AVE 9036 S BALTIMORE AVE | Owned by City | - | RS-2 RS-2 RS-2 B3-2 B3-2 RT-4 B1-5 RT-4 | 10 SOUTH CHICAGO 10 SOUTH DEERING 10 SOUTH CHICAGO | Verified Verified Partially Verified Unverified Unverified Unverified Unverified Unverified | 7/9/2002 - |
| 26-05-105-044-0000 26-07-161-016-0000 26-05-113-011-0000 21-31-422-035-0000 21-31-422-038-0000 26-06-225-012-0000 26-06-225-012-0000 26-06-225-012-0000 26-05-102-034-0000 | 3320 E 90TH ST 10037 S COMMERCIAL AVE 3329 E 91ST ST 2810 E 87TH ST 2818 E 87TH ST 9004 S BALTIMORE AVE 9114 S BALTIMORE AVE 9036 S BALTIMORE AVE 8828 S BUFFALO AVE | Owned by City Owned by City | - | RS-2 RS-2 RS-2 B3-2 RT-4 B1-5 RT-4 RT-3.5 | 10 SOUTH CHICAGO 10 SOUTH DEERING 10 SOUTH CHICAGO | Verified Verified Partially Verified Unverified Unverified Unverified Unverified Unverified Unverified | 7/9/2002 - |
| 26-05-105-044-0000 26-07-161-016-0000 26-07-161-011-0000 21-31-422-035-0000 21-31-422-035-0000 26-06-225-012-0000 26-06-225-012-0000 26-06-225-024-0000 26-05-102-034-0000 26-05-108-025-0000 | 3320 E 90TH ST 10037 S COMMERCIAL AVE 3329 E 91ST ST 2810 E 87TH ST 2818 E 87TH ST 9004 S BALTIMORE AVE 9114 S BALTIMORE AVE 9036 S BALTIMORE AVE 9036 S BALTIMORE AVE 9016 S BUFFALO AVE | Owned by City Owned by City | - | RS-2 RS-2 RS-2 B3-2 B3-2 RT-4 B1-5 RT-4 RT-3.5 RS-3 | 10 SOUTH CHICAGO 10 SOUTH DEERING 10 SOUTH CHICAGO | Verified Verified Partially Verified Unverified Unverified Unverified Unverified Unverified Unverified Unverified Unverified Unverified | 7/9/2002 - |
| 26-05-105-044-0000 26-07-161-016-0000 26-05-113-011-0000 21-31-422-035-0000 21-31-422-038-0000 26-06-225-012-0000 26-06-225-017-0000 26-06-225-024-0000 26-05-102-034-0000 26-05-102-034-0000 26-05-109-028-0000 | 3320 E 90TH ST 10037 S COMMERCIAL AVE 3329 E 915T ST 2810 E 87TH ST 2818 E 87TH ST 9004 S BALTIMORE AVE 9114 S BALTIMORE AVE 9036 S BALTIMORE AVE 8828 S BUFFALO AVE 9016 S BUFFALO AVE 3300 E 915T ST | Owned by City Owned by City | - | RS-2 RS-2 RS-2 B3-2 B3-2 RT-4 B1-5 RT-4 RT-3.5 RS-3 RS-2 | 10 SOUTH CHICAGO 10 SOUTH DEERING 10 SOUTH CHICAGO | Verified Verified Partially Verified Unverified | 7/9/2002 - |
| 26-05-105-044-0000 26-07-161-016-0000 26-07-161-011-0000 21-31-422-035-0000 21-31-422-035-0000 26-06-225-012-0000 26-06-225-017-0000 26-06-225-012-0000 26-05-102-034-0000 26-05-108-025-0000 26-05-109-028-0000 26-05-109-032-0000 | 3320 E 90TH ST 10037 S COMMERCIAL AVE 3329 E 91ST ST 2810 E 87TH ST 2818 E 87TH ST 2818 E 87TH ST 9004 S BALTIMORE AVE 9114 S BALTIMORE AVE 9036 S BALTIMORE AVE 8228 S BUFFALO AVE 9016 S BUFFALO AVE 3300 E 91ST ST 3310 E 91ST ST | Owned by City Owned by City | - | RS-2 RS-2 RS-2 B3-2 B3-2 RT-4 B1-5 RT-4 RT-3.5 RS-3 RS-2 RS-2 | 10 SOUTH CHICAGO 10 SOUTH DEERING 10 SOUTH CHICAGO | Verified Verified Partially Verified Unverified | 7/9/2002 - |
| 26-05-105-044-0000 26-07-161-016-0000 26-07-161-016-0000 21-31-422-035-0000 21-31-422-035-0000 26-06-225-012-0000 26-06-225-012-0000 26-06-225-024-0000 26-05-102-034-0000 26-05-109-028-0000 26-05-109-028-0000 26-05-109-028-0000 26-05-109-028-0000 26-05-109-028-0000 | 3320 E 90TH ST 10037 S COMMERCIAL AVE 3329 E 91ST ST 2810 E 87TH ST 2818 E 87TH ST 9004 S BALTIMORE AVE 9114 S BALTIMORE AVE 9036 S BALTIMORE AVE 9036 S BALTIMORE AVE 8228 S BUFFALO AVE 3300 E 91ST ST 3310 E 91ST ST 3240 E 89TH ST | Owned by City Owned by City | - | RS-2 RS-2 RS-2 B3-2 B3-2 RT-4 B1-5 RT-4 RT-3.5 RS-3 RS-2 RS-2 RS-2 | 10 SOUTH CHICAGO 10 SOUTH CHERING 10 SOUTH CHICAGO | Verified Verified Partially Verified Unverified | 7/9/2002 - |
| 26-05-105-044-0000 26-07-161-016-00000 26-07-161-011-00000 21-31-422-035-0000 21-31-422-038-0000 26-06-225-012-0000 26-06-225-017-0000 26-06-225-024-0000 26-05-102-034-0000 26-05-102-034-0000 26-05-109-032-0000 26-05-109-032-00000 26-05-109-032-00000 26-05-103-031-0000000000000000000000000000 | 3320 E 90TH ST 10037 S COMMERCIAL AVE 3329 E 91ST ST 2810 E 87TH ST 2818 E 87TH ST 9004 S BALTIMORE AVE 9114 S BALTIMORE AVE 9036 S BALTIMORE AVE 8828 S BUFFALO AVE 8828 S BUFFALO AVE 3300 E 91ST ST 3310 E 91ST ST 3240 E 89TH ST 8835 S BUFFALO AVE | Owned by City | - - - | RS-2 RS-2 RS-2 B3-2 B3-2 RT-4 B1-5 RT-4 RT-3.5 RS-3 RS-2 RS-2 RT-4 RT-3.5 | 10 SOUTH CHICAGO | Verified Verified Partially Verified Unverified | 7/9/2002 - |
| 26-05-105-044-0000 26-07-161-016-0000 26-07-161-011-0000 21-31-422-035-0000 21-31-422-035-0000 26-06-225-012-0000 26-06-225-017-0000 26-06-225-017-0000 26-05-102-034-0000 26-05-108-025-0000 26-05-109-028-0000 26-05-109-028-0000 26-05-109-032-0000 26-05-103-014-0000 26-05-103-015-0000 | 3320 E 90TH ST 10037 S COMMERCIAL AVE 3329 E 91ST ST 2810 E 87TH ST 2818 E 87TH ST 2818 E 87TH ST 9004 S BALTIMORE AVE 9114 S BALTIMORE AVE 9036 S BALTIMORE AVE 8282 S BUFFALO AVE 3300 E 91ST ST 3310 E 91ST ST 3240 E 89TH ST 8835 S BUFFALO AVE | Owned by City | - - - | RS-2 RS-2 RS-2 RS-2 B3-2 B3-2 B3-2 RT-4 B1-5 RT-4 RT-3.5 RS-3 RS-2 RS-2 RT-4 RT-3.5 RT-3.5 | 10 SOUTH CHICAGO 10 SOUTH DEERING 10 SOUTH CHICAGO | Verified Verified Partially Verified Unverified | 7/9/2002 - |
| 26-05-105-044-0000 26-07-161-016-00000 26-07-161-011-00000 21-31-422-035-0000 21-31-422-038-0000 26-06-225-012-0000 26-06-225-017-0000 26-06-225-024-0000 26-05-102-034-0000 26-05-102-034-0000 26-05-109-032-0000 26-05-109-032-00000 26-05-109-032-00000 26-05-103-031-0000000000000000000000000000 | 3320 E 90TH ST 10037 S COMMERCIAL AVE 3329 E 91ST ST 2810 E 87TH ST 2818 E 87TH ST 9004 S BALTIMORE AVE 9114 S BALTIMORE AVE 9036 S BALTIMORE AVE 8828 S BUFFALO AVE 8828 S BUFFALO AVE 3300 E 91ST ST 3310 E 91ST ST 3240 E 89TH ST 8835 S BUFFALO AVE | Owned by City | - - - | RS-2 RS-2 RS-2 B3-2 B3-2 RT-4 B1-5 RT-4 RT-3.5 RS-3 RS-2 RS-2 RT-4 RT-3.5 | 10 SOUTH CHICAGO | Verified Verified Partially Verified Unverified | 7/9/2002 - |
| 26-05-105-044-0000 26-07-161-016-0000 26-07-161-016-0000 21-31-422-035-0000 21-31-422-035-0000 21-31-422-038-0000 26-06-225-012-0000 26-06-225-012-0000 26-05-103-034-0000 26-05-109-028-0000 26-05-109-028-0000 26-05-103-015-0000 26-05-103-015-0000 26-05-103-015-0000 26-05-103-015-0000 | 3320 E 90TH ST 10037 S COMMERCIAL AVE 3329 E 91ST ST 2810 E 87TH ST 2818 E 87TH ST 9004 S BALTIMORE AVE 9114 S BALTIMORE AVE 9016 S BALTIMORE AVE 9016 S BALTIMORE AVE 9016 S BUFFALO AVE 3300 E 91ST ST 3310 E 91ST ST 3240 E 89TH ST 8835 S BUFFALO AVE 8837 S BUFFALO AVE 8837 S BUFFALO AVE | Owned by City | - - - | RS-2 RS-2 RS-2 RS-2 B3-2 B3-2 RT-4 B1-5 RT-3.5 RS-2 RS-2 RS-2 RT-3.5 RT-3.5 RT-3.5 | 10 SOUTH CHICAGO | Verified Verified Partially Verified Unverified | 7/9/2002 - |
| 26-05-105-044-0000 26-07-161-016-00000 26-07-161-011-00000 21-31-422-038-0000 21-31-422-038-0000 26-06-225-012-0000 26-06-225-017-0000 26-06-225-024-0000 26-05-108-025-0000 26-05-108-025-0000 26-05-109-032-0000 26-05-109-032-0000 26-05-103-018-0000 26-05-103-018-0000 26-05-103-018-0000 26-05-103-018-0000 26-05-103-018-0000 | 3320 E 90TH ST 10037 S COMMERCIAL AVE 3329 E 91ST ST 2810 E 87TH ST 2818 E 87TH ST 9004 S BALTIMORE AVE 9114 S BALTIMORE AVE 9165 S BALTIMORE AVE 8828 S BUFFALO AVE 9300 E 91ST ST 3310 E 91ST ST 3310 E 91ST ST 8835 S BUFFALO AVE 8837 S BUFFALO AVE 8837 S BUFFALO AVE 8837 S BUFFALO AVE | Owned by City | - - - | RS-2 RS-2 RS-2 RS-2 B3-2 RT-4 B1-5 RT-3.5 RS-3 RS-2 RT-4 RT-3.5 RT-3.5 RT-3.5 RT-3.5 | 10 SOUTH CHICAGO | Verified Verified Partially Verified Unverified | 7/9/2002 - |
| 26-05-105-044-0000 26-07-161-016-00000 26-07-161-016-00000 21-31-422-035-0000 21-31-422-038-0000 26-06-225-012-0000 26-06-225-017-00000 26-06-225-012-00000 26-05-108-025-00000 26-05-109-032-00000 26-05-109-032-00000 26-05-103-013-00000 26-05-103-013-0000000000000000000000000000 | 3320 E 90TH ST 10037 S COMMERCIAL AVE 3329 E 91ST ST 2810 E 87TH ST 2818 E 87TH ST 2818 E 87TH ST 9004 S BALTIMORE AVE 9114 S BALTIMORE AVE 9036 S BALTIMORE AVE 9036 S BALTIMORE AVE 9036 S BUFFALO AVE 9036 S BUFFALO AVE 3006 E 91ST ST 3310 E 91ST ST 3240 E 99TH ST 3240 E 99TH ST 8835 S BUFFALO AVE 8837 S BUFFALO AVE 8837 S BUFFALO AVE 8837 S BUFFALO AVE 8837 S BUFFALO AVE 8829 S BALTIMORE AVE 8991 S BALTIMORE AVE | Owned by City | | RS-2 RS-2 RS-2 RS-2 RS-2 RT-4 RT-3.5 RS-3 RS-2 RS-2 RS-2 RT-4 RT-3.5 RT-3.5 RT-3.5 RT-3.5 RT-3.5 RT-3.5 RT-3.5 RT-3.5 | 10 SOUTH CHICAGO 10 SOUTH DEERING 10 SOUTH CHICAGO | Verified Verified Partially Verified Unverified | 7/9/2002 - |
| 26-05-105-044-0000 26-07-161-016-0000 26-07-161-016-0000 21-31-422-035-0000 21-31-422-035-0000 21-31-422-035-0000 26-06-225-012-0000 26-06-225-012-0000 26-05-108-025-0000 26-05-108-025-0000 26-05-109-028-0000 26-05-109-028-0000 26-05-109-032-0000 26-05-103-015-0000 26-05-103-015-0000 26-05-103-015-0000 26-05-103-015-0000 26-05-103-015-0000 26-05-103-015-0000 26-06-219-007-0000 26-06-219-008-0000 26-06-219-008-0000 26-06-219-016-0000 | 3320 E 90TH ST 10037 S COMMERCIAL AVE 3329 E 91ST ST 2810 E 87TH ST 2818 E 87TH ST 2818 E 87TH ST 9004 S BALTIMORE AVE 9114 S BALTIMORE AVE 9036 S BALTIMORE AVE 828 S BUFFALO AVE 9036 S BUFFALO AVE 3300 E 91ST ST 3310 E 91ST ST 3240 E 89TH ST 8835 S BUFFALO AVE 8833 S BUFFALO AVE 8833 S BUFFALO AVE 8833 S BUFFALO AVE 8833 S BUFFALO AVE 8834 S BUFFALO AVE 8835 S BUFFALO AVE 8837 S BUFFALO AVE 8837 S BUFFALO AVE 8837 S BUFFALO AVE 8837 S BUFFALO AVE 8839 S BUFFALO AVE | Owned by City | | RS-2 RS-2 RS-2 B3-2 B3-2 RT-4 RT-4 RT-3.5 RS-2 RS-2 RT-4 RT-3.5 RT-3.5 RT-3.5 RT-3.5 RT-3.5 RT-3.5 RT-4 RT-4 | 10 SOUTH CHICAGO 10 SOUTH DEERING 10 SOUTH CHICAGO | Verified Verified Partially Verified Unverified | 7/9/2002 - |
| 26-05-105-044-0000 26-07-161-016-00000 26-07-161-016-00000 21-31-422-035-00000 21-31-422-035-00000 21-31-422-038-00000 26-06-225-012-00000 26-06-225-012-00000 26-05-103-034-00000 26-05-109-028-00000 26-05-109-028-00000 26-05-103-018-00000 26-05-103-018-000000 26-05-103-018-0000000000000000000000000000000 | 3320 E 90TH ST 10037 S COMMERCIAL AVE 3329 E 91ST ST 2810 E 87TH ST 2818 E 87TH ST 9004 S BALTIMORE AVE 9114 S BALTIMORE AVE 9114 S BALTIMORE AVE 9016 S BALTIMORE AVE 9016 S BUFFALO AVE 3300 E 91ST ST 3310 E 91ST ST 3240 E 89TH ST 8835 S BUFFALO AVE 8843 S BUFFALO AVE 8857 S BUFFALO AVE 8857 S BUFFALO AVE 8857 S BUFFALO AVE 8857 S BUFFALO AVE 8859 S BALTIMORE AVE 8931 S BALTIMORE AVE 8939 S BRANDON AVE 8906 S BURLEY AVE | Owned by City | | RS-2 RS-2 RS-2 B3-2 B3-2 RT-4 B1-5 RT-3,5 RS-3 RS-2 RS-2 RT-4 RT-3,5 RT-3,5 RT-3,5 RT-3,5 RT-3,5 RT-4 RT-4 RT-4 RT-4 RT-4 RT-4 RT-4 RT-4 | 10 SOUTH CHICAGO | Verified Verified Verified Partially Verified Unverified | 7/9/2002 - |
| 26-05-105-044-0000 26-07-161-016-0000 26-07-161-016-0000 21-31-422-035-0000 21-31-422-035-0000 25-06-225-012-0000 26-06-225-012-0000 26-06-225-012-0000 26-05-102-034-0000 26-05-102-034-0000 26-05-102-034-0000 26-05-103-013-0000 26-05-103-013-0000 26-05-103-015-0000 26-05-103-015-0000 26-05-103-015-0000 26-06-219-016-0000 26-06-219-016-0000 26-06-219-016-0000 26-06-219-016-0000 26-06-220-015-0000 26-06-220-015-0000 26-06-220-015-0000 | 3320 E 90TH ST 10037 S COMMERCIAL AVE 3329 E 91ST ST 2810 E 87TH ST 2818 E 87TH ST 2818 E 87TH ST 9004 S BALTIMORE AVE 9114 S BALTIMORE AVE 9016 S BALTIMORE AVE 9036 S BALTIMORE AVE 9036 S BUFFALO AVE 9036 S BUFFALO AVE 300 E 91ST ST 3310 E 91ST ST 3310 E 91ST ST 3240 E 987TH ST 3240 E 987TH ST 8833 S BUFFALO AVE 8833 S BUFFALO AVE 8833 S BUFFALO AVE 8834 S BUFFALO AVE 8834 S BUFFALO AVE 8835 S BUFFALO AVE 8835 S BUFFALO AVE 8939 S BALTIMORE AVE 8931 S BALTIMORE AVE 8939 S BRANDON AVE 8939 S BRANDON AVE 8939 S BRANDON AVE 8939 S BRANDON AVE 8936 S BURLEY AVE | Owned by City | | RS-2 RS-2 RS-2 B3-2 B3-2 B3-2 RT-4 RT-3 RS-3 RS-3 RS-2 RT-3.5 RT-3.5 RT-3.5 RT-3.5 RT-3.5 RT-4 RT-4 RT-4 RT-4 RT-4 | 10 SOUTH CHICAGO 10 SOUTH DEERING 10 SOUTH CHICAGO | Verified Verified Partially Verified Unverified | 7/9/2002 - |
| 26-05-105-044-0000 26-07-161-016-00000 26-07-161-011-000000000000000000000000000 | 3320 E 90TH ST 10037 S COMMERCIAL AVE 3329 E 91ST ST 2810 E 87TH ST 2818 E 87TH ST 2818 E 87TH ST 9004 S BALTIMORE AVE 9114 S BALTIMORE AVE 9114 S BALTIMORE AVE 9036 S BALTIMORE AVE 9036 S BALTIMORE AVE 9036 S BUTFALO AVE 3300 E 91ST ST 3310 E 91ST ST 3240 E 89TH ST 8835 S BUFFALO AVE 8837 S BUFFALO AVE 8833 S BUFFALO AVE 8833 S BUFFALO AVE 8833 S BUFFALO AVE 8837 S BUFFALO AVE 8837 S BUFFALO AVE 8837 S BUFFALO AVE 8939 S BALTIMORE AVE 8939 S BALTIMORE AVE 8939 S BRANDON AVE 8906 S BURLEY AVE 8906 S BURLEY AVE 8926 S BURLEY AVE | Owned by City | | RS-2 RS-2 RS-2 B3-2 B3-2 B3-2 B3-2 B1-5 RT-4 B1-5 RT-3.5 RS-3 RS-2 RT-3.5 RT-3.5 RT-3.5 RT-3.5 RT-3.5 RT-4 RT-4 RT-4 RT-4 RT-4 RT-4 RS-2 RS-2 RS-2 RS-2 | 10 SOUTH CHICAGO 10 SOUTH DEERING 10 SOUTH CHICAGO | Verified Verified Verified Partially Verified Unverified | 7/9/2002 - |
| 26-05-105-044-0000 26-07-161-016-00000 26-07-161-016-000000 21-31-422-035-00000 21-31-422-035-00000 21-31-422-038-00000 26-06-225-012-00000 26-06-225-012-00000 26-05-103-00000000000000000000000000000000 | 3320 E 90TH ST 10037 S COMMERCIAL AVE 3329 E 91ST ST 2810 E 87TH ST 2818 E 87TH ST 2818 E 87TH ST 9004 S BALTIMORE AVE 9114 S BALTIMORE AVE 9016 S BALTIMORE AVE 9016 S BUFFALO AVE 3300 E 91ST ST 3310 E 91ST ST 3240 E 89TH ST 8835 S BUFFALO AVE 8843 S BUFFALO AVE 8857 S BUFFALO AVE 8859 S BALTIMORE AVE 8931 S BALTIMORE AVE 8931 S BALTIMORE AVE 8935 S BRANDON AVE 8906 S BURLEY AVE 8942 S BURLEY AVE 8942 S BURLEY AVE 8942 S BURLEY AVE | Owned by City | | RS-2 RS-2 RS-2 B3-2 B3-2 RT-4 B1-5 RT-3.5 RS-3 RS-2 RT-4 RT-3.5 RT-3.5 RT-3.5 RT-3.5 RT-3.5 RT-4 RT-4 RT-4 RT-4 RT-4 RT-4 RT-4 RT-4 | 10 SOUTH CHICAGO | Verified Verified Verified Partially Verified Unverified | 7/9/2002 - |
| 26-05-105-044-0000 26-07-161-016-0000 26-07-161-016-0000 21-31-422-035-0000 21-31-422-035-0000 25-06-225-012-0000 26-06-225-012-0000 26-06-225-012-0000 26-05-102-034-0000 26-05-109-028-0000 26-05-109-028-0000 26-05-109-032-0000 26-05-103-014-0000 26-05-103-014-0000 26-05-103-014-0000 26-05-103-015-0000 26-06-219-016-0000 26-06-219-016-0000 26-06-219-016-0000 26-06-220-013-0000 26-06-220-013-0000 26-06-220-013-0000 26-06-220-013-0000 26-06-220-013-0000 26-06-220-013-0000 26-06-220-013-0000 26-06-220-013-0000 26-06-220-013-0000 26-06-220-013-0000 26-06-219-016-0000 26-06-219-016-0000 26-06-219-016-0000 26-06-219-016-0000 26-06-219-016-0000 26-06-219-016-0000 26-06-219-016-0000 26-06-113-017-0000 | 3320 E 90TH ST 10037 S COMMERCIAL AVE 3329 E 91ST ST 2810 E 87TH ST 2818 E 87TH ST 2818 E 87TH ST 9004 S BALTIMORE AVE 9114 S BALTIMORE AVE 9036 S BALTIMORE AVE 9036 S BALTIMORE AVE 8828 S BUFFALO AVE 9036 S BUFFALO AVE 3030 E 91ST ST 3310 E 91ST ST 3240 E 89TH ST 3240 E 89TH ST 8835 S BUFFALO AVE 8837 S BUFFALO AVE 8833 S BUFFALO AVE 8833 S BUFFALO AVE 8834 S BUFFALO AVE 8835 S BUFFALO AVE 8835 S BUFFALO AVE 8931 S BALTIMORE AVE 8931 S BALTIMORE AVE 8931 S BALTIMORE AVE 8931 S BRANDON AVE 8936 S BURLEY AVE 8942 S BURLEY AVE 8942 S BURLEY AVE 8942 S BURLEY AVE 9136 S MACKINAW AVE 3112 E 92ND ST | Owned by City | | RS-2 RS-2 RS-2 RS-2 RT-4 B1-5 RT-4 RT-3.5 RS-3 RS-2 RT-3.5 RT-3.5 RT-3.5 RT-3.5 RT-4 RT-4 RT-4 RT-4 RT-4 RT-4 RT-4 RT-4 | 10 SOUTH CHICAGO | Verified Verified Partially Verified Unverified | 7/9/2002 - |
| 26-05-105-044-0000 26-07-161-016-00000 26-07-161-016-000000000000000000000000000 | 3320 E 90TH ST 10037 S COMMERCIAL AVE 3329 E 91ST ST 2810 E 87TH ST 2818 E 87TH ST 2818 E 87TH ST 9004 S BALTIMORE AVE 9114 S BALTIMORE AVE 9016 S BALTIMORE AVE 8328 S BUFFALO AVE 3300 E 91ST ST 3310 E 91ST ST 3240 E 89TH ST 8835 S BUFFALO AVE 8833 S BUFFALO AVE 8833 S BUFFALO AVE 8843 S BUFFALO AVE 8843 S BUFFALO AVE 8843 S BUFFALO AVE 8843 S BUFFALO AVE 8891 S BUFFALO AVE 8931 S BALTIMORE AVE 8931 S BALTIMORE AVE 8935 S BALTIMORE AVE 8936 S BURLEY AVE 8942 S BURLEY AVE 8942 S BURLEY AVE 8942 S BURLEY AVE 8942 S BURLEY AVE 8943 S BARADON AVE 8943 S BURLEY AVE 8943 S BURLEY AVE 8943 S BURLEY AVE 8943 S BURLEY AVE | Owned by City | | RS-2 RS-2 RS-2 B3-2 B3-2 B3-2 B3-2 B1-5 RT-4 B1-5 RT-3.5 RS-3 RS-2 RT-3.5 RT-3.5 RT-3.5 RT-3.5 RT-4 RT-4 RT-4 RT-4 RT-4 RT-4 RT-4 RT-4 | 10 SOUTH CHICAGO 10 SOUTH DEERING 10 SOUTH CHICAGO | Verified Verified Verified Partially Verified Unverified | 7/9/2002 - |
| 26-05-105-044-0000 26-07-161-016-0000 26-07-161-016-0000 21-31-422-035-0000 21-31-422-035-0000 25-06-225-012-0000 26-06-225-012-0000 26-06-225-012-0000 26-05-102-034-0000 26-05-109-028-0000 26-05-109-028-0000 26-05-109-032-0000 26-05-103-014-0000 26-05-103-014-0000 26-05-103-014-0000 26-05-103-015-0000 26-06-219-016-0000 26-06-219-016-0000 26-06-219-016-0000 26-06-220-013-0000 26-06-220-013-0000 26-06-220-013-0000 26-06-220-013-0000 26-06-220-013-0000 26-06-220-013-0000 26-06-220-013-0000 26-06-220-013-0000 26-06-220-013-0000 26-06-220-013-0000 26-06-219-016-0000 26-06-219-016-0000 26-06-219-016-0000 26-06-219-016-0000 26-06-219-016-0000 26-06-219-016-0000 26-06-219-016-0000 26-06-113-017-0000 | 3320 E 90TH ST 10037 S COMMERCIAL AVE 3329 E 91ST ST 2810 E 87TH ST 2818 E 87TH ST 2818 E 87TH ST 9004 S BALTIMORE AVE 9114 S BALTIMORE AVE 9016 S BALTIMORE AVE 9016 S BUFFALO AVE 3300 E 91ST ST 3310 E 91ST ST 3240 E 89TH ST 8835 S BUFFALO AVE 8843 S BUFFALO AVE 8847 S BUFFALO AVE 8857 S BUFFALO AVE 8857 S BUFFALO AVE 8931 S BALTIMORE AVE 8931 S BALTIMORE AVE 8931 S BALTIMORE AVE 8936 S BANDON AVE 8906 S BURLEY AVE 8942 S BURLEY AVE 9136 S MACKINAW AVE 3312 E 92ND ST 8901 S MACKINAW AVE 8337 S BURLEY AVE | Owned by City | | RS-2 RS-2 RS-2 RS-2 RT-4 B1-5 RT-4 RT-3.5 RS-3 RS-2 RT-3.5 RT-3.5 RT-3.5 RT-3.5 RT-4 RT-4 RT-4 RT-4 RT-4 RT-4 RT-4 RT-4 | 10 SOUTH CHICAGO | Verified Verified Verified Partially Verified Unverified | 7/9/2002 - |
| 26-05-105-044-0000 26-07-161-016-00000 26-07-161-016-00000 21-31-422-035-00000 21-31-422-035-00000 21-31-422-038-00000 26-06-225-012-00000 26-06-225-012-00000 26-05-103-034-00000 26-05-109-028-00000 26-05-109-028-00000 26-05-103-018-00000 26-05-103-018-000000 26-05-103-018-00000 26-05-103-018-00000 26-05-103-018-000000 26-06-219-018-000000 26-06-219-018-000000000000000000000000000000000 | 3320 E 90TH ST 10037 S COMMERCIAL AVE 3329 E 91ST ST 2810 E 87TH ST 2818 E 87TH ST 2818 E 87TH ST 9004 S BALTIMORE AVE 9114 S BALTIMORE AVE 9016 S BALTIMORE AVE 8328 S BUFFALO AVE 3300 E 91ST ST 3310 E 91ST ST 3240 E 89TH ST 8835 S BUFFALO AVE 8833 S BUFFALO AVE 8833 S BUFFALO AVE 8843 S BUFFALO AVE 8843 S BUFFALO AVE 8843 S BUFFALO AVE 8843 S BUFFALO AVE 8891 S BUFFALO AVE 8931 S BALTIMORE AVE 8931 S BALTIMORE AVE 8935 S BALTIMORE AVE 8936 S BURLEY AVE 8942 S BURLEY AVE 8942 S BURLEY AVE 8942 S BURLEY AVE 8942 S BURLEY AVE 8943 S BARADON AVE 8943 S BURLEY AVE 8943 S BURLEY AVE 8943 S BURLEY AVE 8943 S BURLEY AVE | Owned by City | | RS-2 RS-2 RS-2 B3-2 B3-2 RT-4 B1-5 RT-3,5 RS-3 RS-2 RS-2 RT-4 RT-3,5 RT-3,5 RT-3,5 RT-3,5 RT-3,5 RT-4 RT-4 RT-4 RT-4 RT-4 RT-4 RT-4 RT-4 | 10 SOUTH CHICAGO 10 SOUTH DEERING 10 SOUTH CHICAGO | Verified Verified Verified Partially Verified Unverified | 7/9/2002 - |
| 26-05-105-044-0000 26-07-161-016-0000 26-07-161-016-0000 21-31-422-035-0000 21-31-422-035-0000 21-31-422-038-0000 26-06-225-017-0000 26-06-225-017-0000 26-05-102-034-0000 26-05-102-034-0000 26-05-109-028-0000 26-05-109-028-0000 26-05-109-032-0000 26-05-103-014-0000 26-05-103-014-0000 26-05-103-014-0000 26-05-103-018-0000 26-06-219-007-0000 26-06-219-016-0000 26-06-219-016-0000 26-06-220-013-0000 26-06-220-013-0000 26-06-220-013-0000 26-06-220-013-0000 26-06-219-016-0000 26-06-219-016-0000 26-06-219-016-0000 26-05-113-037-0000 26-05-113-037-0000 26-05-113-037-0000 26-05-113-037-0000 26-05-110-010-0000 21-33-23-01-019-00000 26-33-307-010-00000 | 3320 E 90TH ST 10037 S COMMERCIAL AVE 3329 E 91ST ST 2810 E 87TH ST 2818 E 87TH ST 2818 E 87TH ST 9004 S BALTIMORE AVE 9114 S BALTIMORE AVE 9036 S BALTIMORE AVE 9036 S BALTIMORE AVE 9036 S BALTIMORE AVE 9036 S BUFFALO AVE 9036 S BUFFALO AVE 9030 E 91ST ST 3310 E 91ST ST 3310 E 91ST ST 3240 E 89TH ST 3240 E 89TH ST 8835 S BUFFALO AVE 8837 S BUFFALO AVE 8833 S BUFFALO AVE 8833 S BUFFALO AVE 8834 S BUFFALO AVE 8939 S BALTIMORE AVE 8931 S BALTIMORE AVE 8939 S BALTIMORE AVE 8939 S BRANDON AVE 8939 S BRANDON AVE 8936 S BURLEY AVE 8942 S BURLEY AVE 9342 S BURLEY AVE 9345 S BURLEY AVE 9357 S BURLEY AVE 9357 S BURLEY AVE | Owned by City | | RS-2 RS-2 RS-2 RS-2 RT-4 B1-5 RT-4 B1-5 RT-3.5 RS-3 RS-2 RT-3.5 RT-3.5 RT-3.5 RT-3.5 RT-4 RT-4 RT-4 RT-4 RT-4 RT-4 RT-4 RT-4 | 10 SOUTH CHICAGO | Verified Verified Verified Partially Verified Unverified | 7/9/2002 - |
| 26-05-105-044-0000 26-07-161-016-00000 26-07-161-016-000000000000000000000000000 | 3320 E 90TH ST 10037 S COMMERCIAL AVE 3329 E 91ST ST 2810 E 87TH ST 2818 E 87TH ST 2818 E 87TH ST 9004 S BALTIMORE AVE 9114 S BALTIMORE AVE 9016 S BALTIMORE AVE 9016 S BUFFALO AVE 3300 E 91ST ST 3310 E 91ST ST 3240 E 89TH ST 8835 S BUFFALO AVE 8837 S BUFFALO AVE 8833 S BUFFALO AVE 8833 S BUFFALO AVE 8833 S BUFFALO AVE 8833 S BUFFALO AVE 8837 S BUFFALO AVE 8931 S BALTIMORE AVE 8931 S BALTIMORE AVE 8931 S BALTIMORE AVE 8939 S BRANDON AVE 8906 S BURLEY AVE 8942 S BURLEY AVE 9942 S BURLEY AVE 9136 S MACKINAW AVE 3375 S BURLEY AVE 9136 S MACKINAW AVE 8337 S BURLEY AVE | Owned by City Ow | | RS-2 RS-2 RS-2 B3-2 B3-2 B3-2 B3-2 B1-5 RT-4 B1-5 RT-3.5 RS-2 RT-3.5 RT-3.5 RT-3.5 RT-3.5 RT-3.5 RT-4 RT-4 RT-4 RT-4 RT-4 RS-2 RT-4 RT-4 RS-2 RS-2 RS-2 RT-4 RT-4 RT-4 RT-4 RS-2 RS-2 RT-4 RT-4 RS-2 RS-2 RT-4 RT-4 RS-2 RS-2 RT-4 RT-4 RT-4 RT-4 RT-4 RT-4 RT-4 RT-4 | 10 SOUTH CHICAGO 10 SOUTH DEERING 10 SOUTH CHICAGO | Verified Verified Verified Partially Verified Unverified | 7/9/2002 - |
| 26-05-105-044-0000 26-07-161-016-00000 26-07-161-016-000000 21-31-422-035-00000 21-31-422-035-00000 21-31-422-035-00000 26-06-225-012-00000 26-06-225-012-00000 26-06-225-012-00000 26-05-108-025-00000 26-05-109-028-00000 26-05-109-028-00000 26-05-109-032-00000 26-05-109-032-00000 26-05-103-015-00000 26-05-103-015-00000 26-05-103-015-00000 26-06-219-007-00000 26-06-219-007-00000 26-06-219-007-00000 26-06-219-007-00000 26-06-219-007-00000 26-06-219-007-000000 26-06-219-007-000000000000000000000000000000000 | 3320 E 90TH ST 10037 S COMMERCIAL AVE 3329 E 91ST ST 2810 E 87TH ST 2818 E 87TH ST 2818 E 87TH ST 9004 S BALTIMORE AVE 9114 S BALTIMORE AVE 9114 S BALTIMORE AVE 9036 S BALTIMORE AVE 9036 S BALTIMORE AVE 9036 S BUFFALO AVE 3300 E 91ST ST 3310 E 91ST ST 3240 E 89TH ST 8835 S BUFFALO AVE 8833 S BUFFALO AVE 8833 S BUFFALO AVE 8833 S BUFFALO AVE 8833 S BUFFALO AVE 8837 S BUFFALO AVE 8837 S BUFFALO AVE 8931 S BALTIMORE AVE 8931 S BALTIMORE AVE 8939 S BRANDON AVE 8906 S BURLEY AVE 8942 S BURLEY AVE 9136 S MACKINAW AVE 3357 S BURLEY AVE 9136 S MACKINAW AVE 3357 S BURLEY AVE 12637 S COMMERCIAL AVE 8343 S BUFFALO AVE | Owned by City | | RS-2 RS-2 RS-2 RS-2 RS-2 RT-4 B1-5 RT-3 RS-3 RS-2 RT-3.5 RT-3.5 RT-3.5 RT-3.5 RT-3.5 RT-4 RT-4 RT-4 RT-4 RS-2 RT-4 RT-4 RS-2 RS-2 RT-4 RS-2 RS-2 RT-4 RS-2 RS-2 RT-4 RS-2 RS-2 RT-4 RS-2 RS-2 RS-2 RT-4 RS-2 RS-2 RT-4 RS-2 RS-2 RT-4 RS-2 RS-2 RT-4 RS-2 RS-2 RT-4 RS-2 RS-2 RT-4 RS-2 RS-2 RT-4 RS-2 RS-2 RT-4 RS-2 RS-2 RT-4 RS-2 RS-2 RT-4 RS-2 RS-2 RT-4 RS-2 RS-2 RT-4 RS-2 RS-2 RT-4 RS-2 RS-2 RS-2 RS-2 RT-4 RS-2 RS-2 RS-2 RS-2 RS-2 RS-2 RS-2 RS-2 | 10 SOUTH CHICAGO 10 SOUTH CHERING 10 SOUTH CHICAGO | Verified Verified Verified Partially Verified Unverified | 7/9/2002 - |
| 26-05-105-044-0000 26-07-161-016-0000 26-07-161-016-0000 21-31-422-035-0000 21-31-422-035-0000 25-06-225-012-0000 26-06-225-012-0000 26-06-225-012-0000 26-05-108-025-0000 26-05-108-025-0000 26-05-109-028-0000 26-05-103-018-0000 26-05-103-018-0000 26-05-103-018-0000 26-05-103-018-0000 26-05-103-018-0000 26-06-219-00000 26-06-219-0000 26-06-219-018-0000 26-06-219-018-0000 26-06-219-018-0000 26-06-219-018-0000 26-06-219-018-0000 26-06-219-018-0000 26-06-219-018-0000 26-06-219-018-0000 26-06-219-018-0000 26-06-219-018-0000 26-06-219-018-0000 26-06-219-018-0000 26-06-219-018-0000 26-06-219-018-0000 26-06-219-018-0000 26-05-113-037-0000 26-05-113-037-0000 26-05-113-037-0000 26-05-113-037-0000 26-05-113-037-0000 26-05-113-05-018-0000 26-05-113-05-018-0000 26-05-113-05-018-0000 26-05-113-05-018-0000 26-05-113-05-018-0000 26-05-113-05-018-0000 26-05-113-05-018-0000 26-05-113-05-05-0000 21-32-205-002-0000 21-32-205-002-0000 21-32-205-035-0000 | 3320 E 90TH ST 10037 S COMMERCIAL AVE 3329 E 91ST ST 2810 E 87TH ST 2818 E 87TH ST 2818 E 87TH ST 2818 E 87TH ST 9004 S BALTIMORE AVE 9114 S BALTIMORE AVE 9134 S BALTIMORE AVE 9036 S BALTIMORE AVE 9036 S BUFFALO AVE 9036 S BUFFALO AVE 9036 S BUFFALO AVE 9037 S BUFFALO AVE 9039 S BALTIMORE AVE 9039 S BURLEY AVE 9042 S BURLEY AVE 9042 S BURLEY AVE 9042 S BURLEY AVE 9043 S BUFFALO AVE | Owned by City | | RS-2 RS-2 RS-2 RS-2 RS-2 RT-4 RT-3.5 RS-3 RS-2 RT-3.5 RT-3.5 RT-3.5 RT-4 RT-4 RT-4 RT-4 RT-4 RT-4 RT-4 RT-4 | 10 SOUTH CHICAGO | Verified Verified Verified Partially Verified Unverified | 7/9/2002 - |
| 26-05-105-044-0000 26-07-161-016-0000 26-07-161-016-0000 21-31-422-035-0000 21-31-422-035-0000 21-31-422-038-0000 26-06-225-011-0000 26-06-225-012-0000 26-05-108-025-0000 26-05-108-025-0000 26-05-109-028-0000 26-05-109-028-0000 26-05-109-028-0000 26-05-103-015-0000 26-05-103-015-0000 26-05-103-015-0000 26-05-103-015-0000 26-06-219-007-0000 26-06-219-018-00000 26-06-219-018-00000 26-06-219-018-00000 26-06-219-018-00000 26-06-219-018-00000 26-06-219-018-00000 26-06-219-018-00000 26-06-220-031-00000 26-06-220-031-00000 26-06-220-031-00000 26-06-220-031-00000 26-05-113-025-000000 26-05-113-025-0000000000000000000000000000000000 | 3320 E 90TH ST 10037 S COMMERCIAL AVE 3329 E 91ST ST 2810 E 87TH ST 2818 E 87TH ST 2818 E 87TH ST 2818 E 87TH ST 2818 E 87TH ST 9004 S BALTIMORE AVE 9114 S BALTIMORE AVE 9036 S BALTIMORE AVE 9036 S BALTIMORE AVE 9036 S BALTIMORE AVE 9036 S BUFFALO AVE 3300 E 91ST ST 3300 E 91ST ST 3301 E 91ST ST 3240 E 89TH ST 3240 E 89TH ST 8833 S BUFFALO AVE 8833 S BUFFALO AVE 8833 S BUFFALO AVE 8834 S BUFFALO AVE 8834 S BUFFALO AVE 8939 S BALTIMORE AVE 8939 S BALTIMORE AVE 8931 S BALTIMORE AVE 8931 S BALTIMORE AVE 8939 S BRANDON AVE 8906 S BURLEY AVE 8942 S BURLEY AVE 9316 S MACKINAW AVE 8337 S BUFFALO ST 8901 S MACKINAW AVE 8337 S BUFFALO AVE 8343 S BUFFALO AVE 8343 S BUFFALO AVE 8343 S BUFFALO AVE 8343 S BUFFALO AVE 8403 S BURLEY AVE | Owned by City | | RS-2 RS-2 RS-2 RS-2 RS-2 RT-4 B1-5 RT-4 RT-3.5 RS-3 RS-2 RT-3.5 RT-3.5 RT-3.5 RT-4 RT-4 RT-4 RT-4 RT-4 RT-4 RT-4 RT-4 | 10 SOUTH CHICAGO 10 SOUTH DEERING 10 SOUTH CHICAGO | Verified Verified Verified Partially Verified Unverified | 7/9/2002 - |
| 26-05-105-044-0000 26-07-161-016-00000 26-07-161-016-000000000000000000000000000 | 3320 E 90TH ST 10037 S COMMERCIAL AVE 3329 E 91ST ST 2810 E 87TH ST 2818 E 87TH ST 2818 E 87TH ST 9004 S BALTIMORE AVE 9114 S BALTIMORE AVE 9114 S BALTIMORE AVE 9036 S BALTIMORE AVE 9036 S BALTIMORE AVE 9036 S BUTFALO AVE 3300 E 91ST ST 3310 E 91ST ST 3240 E 89TH ST 8835 S BUFFALO AVE 8833 S BUFFALO AVE 8833 S BUFFALO AVE 8833 S BUFFALO AVE 8833 S BUFFALO AVE 8837 S BUFFALO AVE 8931 S BALTIMORE AVE 8931 S BALTIMORE AVE 8939 S BRANDON AVE 8906 S BURLEY AVE 8942 S BURLEY AVE 9942 S BURLEY AVE 9316 S MACKINAW AVE 3357 S BURLEY AVE 1363 S BURLEY AVE 1364 S BUTFALO AVE 1375 S BURLEY AVE 1384 S BUFFALO AVE 1484 S BURLEY AVE | Owned by City Ow | | RS-2 RS-2 RS-2 B3-2 B3-2 B3-2 B3-2 B3-2 B1-5 RT-4 B1-5 RT-3.5 RS-2 RT-3.5 RT-3.5 RT-3.5 RT-3.5 RT-3.5 RT-4 RT-4 RT-4 RT-4 RT-4 RS-2 RS-2 RT-4 RT-4 RS-2 RS-2 RT-4 RS-2 RS-2 RT-4 RS-2 RS-2 RT-4 RS-2 RS-2 RT-4 RS-2 RS-2 RT-4 RS-2 RS-2 RT-4 RS-2 RS-2 RT-4 RS-2 RS-2 RT-4 RS-2 RS-2 RT-4 RS-2 RS-2 RT-4 RS-2 RS-2 RT-4 RS-2 RS-2 RS-2 RT-4 RS-2 RS-2 RT-4 RS-2 RS-2 RS-2 RT-4 RS-2 RS-2 RS-2 RS-2 RS-2 RS-2 RS-2 RS-2 | 10 SOUTH CHICAGO 10 SOUTH CHERING 10 SOUTH CHICAGO | Verified Verified Verified Partially Verified Unverified | 7/9/2002 - |
| 26-05-105-044-0000 26-07-161-016-0000 26-07-161-016-0000 21-31-422-035-0000 21-31-422-035-0000 25-06-225-012-0000 26-06-225-012-0000 26-06-225-012-0000 26-05-108-025-0000 26-05-108-025-0000 26-05-109-028-0000 26-05-103-014-0000 26-05-103-014-0000 26-05-103-014-0000 26-05-103-014-0000 26-05-103-015-0000 26-06-219-0000 26-06-219-0000 26-06-219-0000 26-06-219-016-0000 26-06-220-023-0000 26-06-220-031-0000 26-06-220-031-0000 26-06-220-031-0000 26-06-220-031-0000 26-06-220-031-0000 26-06-220-031-0000 26-05-113-037-0000 26-05-110-001-0000 21-32-201-019-0000 21-32-205-015-0000 21-32-205-015-0000 21-32-205-015-0000 21-32-205-015-0000 21-32-205-015-0000 21-32-205-015-0000 21-32-205-015-0000 21-32-205-015-0000 21-32-205-015-0000 21-32-205-015-0000 21-32-205-015-0000 | 3320 E 90TH ST 10037 S COMMERCIAL AVE 3329 E 91ST ST 2810 E 87TH ST 2818 E 87TH ST 2818 E 87TH ST 2818 E 87TH ST 9004 S BALTIMORE AVE 9114 S BALTIMORE AVE 9134 S BALTIMORE AVE 9036 S BALTIMORE AVE 9036 S BUFFALO AVE 9036 S BUFFALO AVE 9036 S BUFFALO AVE 9030 E 91ST ST 3310 E 91ST ST 3340 E 91ST ST 3240 E 99TH ST 3240 E 99TH ST 8833 S BUFFALO AVE 8939 S BALTIMORE AVE 8939 S BALTIMORE AVE 8939 S BALTIMORE AVE 8939 S BRANDON AVE 8936 S BURLEY AVE 8936 S BURLEY AVE 9942 S BURLEY AVE 9942 S BURLEY AVE 9331 S BALTIMORE AVE 9335 S BURLEY AVE 9343 S BUFFALO AVE 8343 S BUFFALO AVE 8403 S BURLEY AVE 8403 S BURLEY AVE 8403 S BURLEY AVE 8403 S BURLEY AVE | Owned by City | | RS-2 RS-2 RS-2 RS-2 RS-2 RT-4 RT-3.5 RS-3 RS-2 RT-3.5 RT-3.5 RT-3.5 RT-3.5 RT-4 RT-4 RT-4 RT-4 RT-4 RS-2 RS-2 RT-4 RT-4 RT-4 RS-2 RT-4 RT-4 RT-4 RT-4 RT-4 RT-4 RT-4 RT-4 | 10 SOUTH CHICAGO | Verified Verified Verified Partially Verified Unverified | 7/9/2002 - |
| 26-05-105-044-0000 26-07-161-016-00000 26-07-161-016-000000000000000000000000000 | 3320 E 90TH ST 10037 S COMMERCIAL AVE 3329 E 91ST ST 2810 E 87TH ST 2818 E 87TH ST 2818 E 87TH ST 2818 E 87TH ST 2818 E 87TH ST 9004 S BALTIMORE AVE 9114 S BALTIMORE AVE 9036 S BALTIMORE AVE 9036 S BALTIMORE AVE 9036 S BALTIMORE AVE 9036 S BUFFALO AVE 3300 E 91ST ST 3310 E 91ST ST 3310 E 91ST ST 3240 E 89TH ST 3240 E 89TH ST 8835 S BUFFALO AVE 8833 S BUFFALO AVE 8833 S BUFFALO AVE 8833 S BUFFALO AVE 8834 S BUFFALO AVE 8837 S BUFFALO AVE 8837 S BUFFALO AVE 8839 S BALTIMORE AVE 8931 S BALTIMORE AVE 8931 S BALTIMORE AVE 8931 S BALTIMORE AVE 8931 S BALTIMORE AVE 8932 S BURLEY AVE 8942 S BURLEY AVE 8942 S BURLEY AVE 9136 S MACKINAW AVE 3337 S BUFFALO AVE 13464 S BUFFALO AVE 13464 S BALTIMORE AVE 8343 S BUFFALO AVE 13464 S BALTIMORE AVE 4040 S BURLEY AVE | Owned by City | | RS-2 RS-2 RS-2 RS-2 RS-2 RT-4 B1-5 RT-4 RT-3.5 RS-2 RT-3.5 RT-3.5 RT-3.5 RT-3.5 RT-4 RT-4 RT-4 RT-4 RT-4 RT-4 RT-4 RT-4 | 10 SOUTH CHICAGO | Verified Verified Verified Partially Verified Unverified | 7/9/2002 - |
| 26-05-105-044-0000 26-07-161-016-0000 26-07-161-016-0000 21-31-422-035-0000 21-31-422-035-0000 25-06-225-012-0000 26-06-225-012-0000 26-06-225-012-0000 26-05-108-025-0000 26-05-108-025-0000 26-05-109-028-0000 26-05-103-014-0000 26-05-103-014-0000 26-05-103-014-0000 26-05-103-014-0000 26-05-103-015-0000 26-06-219-0000 26-06-219-0000 26-06-219-0000 26-06-219-016-0000 26-06-220-023-0000 26-06-220-031-0000 26-06-220-031-0000 26-06-220-031-0000 26-06-220-031-0000 26-06-220-031-0000 26-06-220-031-0000 26-05-113-037-0000 26-05-110-001-0000 21-32-201-019-0000 21-32-205-015-0000 21-32-205-015-0000 21-32-205-015-0000 21-32-205-015-0000 21-32-205-015-0000 21-32-205-015-0000 21-32-205-015-0000 21-32-205-015-0000 21-32-205-015-0000 21-32-205-015-0000 21-32-205-015-0000 | 3320 E 90TH ST 10037 S COMMERCIAL AVE 3329 E 91ST ST 2810 E 87TH ST 2818 E 87TH ST 2818 E 87TH ST 2818 E 87TH ST 9004 S BALTIMORE AVE 9114 S BALTIMORE AVE 9134 S BALTIMORE AVE 9036 S BALTIMORE AVE 9036 S BUFFALO AVE 9036 S BUFFALO AVE 9036 S BUFFALO AVE 9030 E 91ST ST 3310 E 91ST ST 3340 E 91ST ST 3240 E 99TH ST 3240 E 99TH ST 8833 S BUFFALO AVE 8939 S BALTIMORE AVE 8939 S BALTIMORE AVE 8939 S BALTIMORE AVE 8939 S BRANDON AVE 8936 S BURLEY AVE 8936 S BURLEY AVE 9942 S BURLEY AVE 9942 S BURLEY AVE 9331 S BALTIMORE AVE 9335 S BURLEY AVE 9343 S BUFFALO AVE 8343 S BUFFALO AVE 8403 S BURLEY AVE 8403 S BURLEY AVE 8403 S BURLEY AVE 8403 S BURLEY AVE | Owned by City | | RS-2 RS-2 RS-2 RS-2 RS-2 RT-4 RT-3.5 RS-3 RS-2 RT-3.5 RT-3.5 RT-3.5 RT-3.5 RT-4 RT-4 RT-4 RT-4 RT-4 RS-2 RS-2 RT-4 RT-4 RT-4 RS-2 RT-4 RT-4 RT-4 RT-4 RT-4 RT-4 RT-4 RT-4 | 10 SOUTH CHICAGO | Verified Verified Verified Partially Verified Unverified | 7/9/2002 - |
| 26-05-105-044-0000 26-07-161-016-00000 26-07-161-016-000000 21-31-422-035-00000 21-31-422-035-00000 21-31-422-035-00000 26-06-225-012-00000 26-06-225-012-00000 26-06-225-012-00000 26-05-108-025-00000 26-05-108-025-00000 26-05-109-028-00000 26-05-109-032-00000 26-05-109-032-00000 26-05-103-015-00000 26-05-103-015-00000 26-05-103-015-00000 26-06-219-007-00000 26-06-219-007-00000 26-06-219-007-00000 26-06-219-007-00000 26-06-219-007-00000 26-06-219-007-00000 26-06-219-007-000000 26-06-219-007-000000000000000000000000000000000 | 3320 E 90TH ST 10037 S COMMERCIAL AVE 3329 E 91ST ST 2810 E 87TH ST 2818 E 87TH ST 2818 E 87TH ST 9004 S BALTIMORE AVE 9114 S BALTIMORE AVE 9114 S BALTIMORE AVE 9036 S BALTIMORE AVE 9036 S BALTIMORE AVE 9036 S BUTFALO AVE 9036 S BUTFALO AVE 90315 ST 3310 E 91ST ST 3240 E 89TH ST 8835 S BUFFALO AVE 8833 S BUFFALO AVE 8931 S BALTIMORE AVE 8931 S BALTIMORE AVE 8931 S BALTIMORE AVE 8939 S BRANDON AVE 8906 S BURLEY AVE 9936 S BURLEY AVE 9336 S BURLEY AVE 9336 S BURLEY AVE 9336 S BURLEY AVE 9337 S BURLEY AVE 9337 S BURLEY AVE 9338 S BUTFALO AVE 8337 S BURLEY AVE 9342 S BURLEY AVE 9342 S BURLEY AVE 9344 S BURLEY AVE 9345 S BURLEY AVE 9346 S BURLEY AVE 12637 S COMMERCIAL AVE 8343 S BUFFALO AVE 13464 S BALTIMORE AVE 8403 S BUFFALO AVE 8434 S BURLEY AVE 9238 S BURLEY AVE 9238 S BURLEY AVE 9238 S BURLEY AVE | Owned by City Ow | | RS-2 RS-2 RS-2 RS-2 RS-2 RT-4 RT-3.5 RS-3 RS-2 RT-3.5 RT-3.5 RT-3.5 RT-3.5 RT-3.5 RT-4 RT-4 RT-4 RT-4 RS-2 RT-4 RT-4 RS-2 RT-4 RT-4 RS-2 RT-4 RS-2 RT-4 RS-2 RT-4 RS-2 RT-4 RS-2 RT-4 RS-2 RT-4 RS-2 RT-4 RS-2 RS-2 RT-4 RS-2 RS-2 RT-4 RS-2 RS-2 RT-4 RS-2 RT-4 RS-2 RS-2 RT-4 RS-2 RS-2 RT-4 RS-2 RS-2 RT-4 RS-2 RS-2 RS-2 RT-4 RS-2 RS-2 RS-2 RS-2 RS-2 RS-2 RS-2 RS-2 | 10 SOUTH CHICAGO | Verified Verified Verified Partially Verified Unverified | 7/9/2002 - |
| 26-05-105-044-0000 26-07-161-016-0000 26-07-161-016-0000 21-31-422-035-0000 21-31-422-035-0000 25-06-225-012-0000 26-06-225-012-0000 26-06-225-012-0000 26-05-108-025-0000 26-05-109-028-0000 26-05-109-028-0000 26-05-109-032-0000 26-05-109-032-0000 26-05-103-014-0000 26-05-103-014-0000 26-05-103-015-0000 26-06-219-016-0000 26-06-219-016-0000 26-06-220-021-0000 26-06-220-013-0000 26-06-220-013-0000 26-06-220-013-0000 26-06-220-013-0000 26-06-220-013-0000 26-06-220-013-0000 26-06-220-013-0000 26-06-220-013-0000 26-05-113-037-0000 26-05-110-0000 21-32-202-016-0000 21-32-205-019-0000 21-32-205-019-0000 21-32-205-019-0000 21-32-205-019-0000 21-32-205-019-0000 21-32-205-019-0000 21-32-205-019-0000 21-32-205-019-0000 21-32-205-019-0000 21-32-205-019-0000 21-31-410-47-0000 21-31-410-47-0000 21-31-410-310-0000 21-31-410-310-0000 21-31-410-310-0000 21-31-410-310-0000 21-31-410-310-0000 21-31-410-310-0000 21-31-410-310-0000 21-31-410-310-0000 21-31-410-310-0000 21-31-410-310-0000 21-31-410-310-0000 21-31-410-310-0000 21-31-410-310-0000 21-31-410-310-0000 21-31-410-310-0000 21-31-410-310-0000 21-31-410-310-0000 21-31-410-310-0000 21-31-410-310-0000 21-31-410-310-0000 21-31-410-310-0000 21-31-410-310-0000 21-31-410-310-0000 21-31-410-310-0000 21-31-410-310-0000 21-31-410-310-0000 21-31-410-310-0000 21-31-410-310-0000 21-31-410-310-0000 | 3320 E 90TH ST 10037 S COMMERCIAL AVE 3329 E 91ST ST 2810 E 87TH ST 2818 E 87TH ST 2818 E 87TH ST 2818 E 87TH ST 9004 S BALTIMORE AVE 9114 S BALTIMORE AVE 9036 S BALTIMORE AVE 9036 S BALTIMORE AVE 9036 S BUFFALO AVE 9036 S BUFFALO AVE 9036 S BUFFALO AVE 9036 S BUFFALO AVE 9030 E 91ST ST 3310 E 91ST ST 3240 E 99TH ST 3240 E 99TH ST 3240 E 99TH ST 8833 S BUFFALO AVE 8833 S BUFFALO AVE 8833 S BUFFALO AVE 8833 S BUFFALO AVE 8834 S BUFFALO AVE 8939 S BALTIMORE AVE 8939 S BALTIMORE AVE 8939 S BRANDON AVE 8939 S BRANDON AVE 8939 S BRANDON AVE 8936 S BURLEY AVE 8936 S BURLEY AVE 9342 S BURLEY AVE 9342 S BURLEY AVE 9343 S BUFFALO AVE 8343 S BUFFALO AVE 8403 S BURLEY AVE 8404 S BUFFALO AVE 8434 S BUFFALO AVE 8434 S BUFFALO AVE 8435 S BURLEY AVE 8408 S BURLEY AVE | Owned by City Ow | | RS-2 RS-2 RS-2 RS-2 RS-2 RT-4 RT-3.5 RS-3 RS-2 RT-3.5 RT-3.5 RT-3.5 RT-3.5 RT-4 RT-4 RT-4 RT-4 RT-4 RS-2 RS-2 RT-4 RT-4 RT-4 RS-2 RT-4 RT-4 RT-4 RT-4 RT-4 RT-4 RT-4 RT-4 | 10 SOUTH CHICAGO 10 SOUTH DEERING 10 SOUTH CHICAGO | Verified Verified Verified Partially Verified Unverified | 7/9/2002 - |
| 26-05-105-044-0000 26-07-161-016-00000 26-07-161-016-000000 21-31-422-035-00000 21-31-422-035-00000 21-31-422-038-00000 26-06-225-0112-00000 26-06-225-0112-00000 26-05-108-025-00000 26-05-108-025-00000 26-05-109-028-00000 26-05-109-028-00000 26-05-109-028-00000 26-05-109-0109-000000 26-05-103-0118-00000 26-05-103-0118-00000 26-05-103-0118-00000 26-05-103-0118-00000 26-06-219-007-00000 26-06-219-007-00000 26-06-219-007-00000 26-06-219-007-000000000000000000000000000000000 | 3320 E 90TH ST 10037 S COMMERCIAL AVE 3329 E 91ST ST 2810 E 87TH ST 2818 E 87TH ST 2818 E 87TH ST 2818 E 87TH ST 2818 E 87TH ST 9004 S BALTIMORE AVE 9114 S BALTIMORE AVE 9036 S BALTIMORE AVE 9036 S BALTIMORE AVE 9036 S BUFFALO AVE 9036 S BUFFALO AVE 9030 E 91ST ST 3310 E 91ST ST 3310 E 91ST ST 3340 E 991S ST 3824 E 897TH ST 8835 S BUFFALO AVE 8837 S BUFFALO AVE 8833 S BUFFALO AVE 8833 S BUFFALO AVE 8833 S BUFFALO AVE 8834 S BUFFALO AVE 8939 S BALTIMORE AVE 8939 S BALTIMORE AVE 8939 S BALTIMORE AVE 8939 S BRANDON AVE 8936 S BURLEY AVE 9392 S BURLEY AVE 9342 S BURLEY AVE 9342 S BURLEY AVE 9342 S BURLEY AVE 9343 S BUFFALO AVE 8343 S BUFFALO AVE 8443 S BUFFALO AVE 8443 S BUFFALO AVE 8408 S BUFFALO AVE 9360 S BURLEY AVE 9360 S BURLEY AVE 9360 S BURLEY AVE 9360 S BURLEY AVE 9375 S BURLEY AVE 938 S BURLEY AVE 938 S BURLEY AVE 938 S BURLEY AVE 938 S BURLEY AVE 9360 S BRANDON AVE 12601 S COMMERCIAL AVE | Owned by City Ow | | RS-2 RS-2 RS-2 RS-2 RS-2 RT-4 B1-5 RT-4 RT-3.5 RS-2 RT-3.5 RT-3.5 RT-3.5 RT-3.5 RT-4 RT-4 RT-4 RT-4 RT-4 RT-4 RT-4 RT-4 | 10 SOUTH CHICAGO | Verified Verified Verified Partially Verified Unverified | 7/9/2002 - 8/16/1972 |
| 26-05-105-044-0000 26-07-161-016-00000 26-07-161-016-000000 21-31-422-035-00000 21-31-422-035-00000 26-06-225-012-00000 26-06-225-012-00000 26-06-225-012-00000 26-06-225-012-00000 26-05-109-028-00000 26-05-109-028-00000 26-05-109-032-00000 26-05-109-032-00000 26-05-103-015-00000 26-05-103-015-00000 26-05-103-015-000000 26-05-103-015-0000000000000000000000000000 | 3320 E 90TH ST 10037 S COMMERCIAL AVE 3329 E 91ST ST 2810 E 87TH ST 2810 E 87TH ST 2818 E 87TH ST 2818 E 87TH ST 9004 S BALTIMORE AVE 9114 S BALTIMORE AVE 9036 S BALTIMORE AVE 9036 S BALTIMORE AVE 9036 S BALTIMORE AVE 9036 S BUFFALO AVE 3300 E 91ST ST 3310 E 91ST ST 3240 E 89TH ST 8835 S BUFFALO AVE 8833 S BUFFALO AVE 8929 S BALTIMORE AVE 8931 S BALTIMORE AVE 8935 S BALTIMORE AVE 8935 S BALTIMORE AVE 8942 S BURLEY AVE 9365 S BURLEY AVE 9365 S BURLEY AVE 9364 S BURLEY AVE 9364 S BURLEY AVE 9364 S BURLEY AVE 9365 S BURLEY AVE 9364 S BURLEY AVE 9365 S BURLEY AVE 9385 S BURLEY AVE 9365 S BRALTIMORE AVE | Owned by City Ow | | RS-2 RS-2 RS-2 RS-2 RS-2 RT-4 RT-3.5 RS-3 RS-2 RT-3.5 RT-3.5 RT-3.5 RT-3.5 RT-3.5 RT-4 RT-4 RT-4 RT-4 RT-4 RS-2 RT-4 RT-4 RS-2 RT-4 RS-2 RT-4 RS-2 RT-4 RS-2 RT-4 RS-2 RT-4 RS-2 RT-4 RS-2 RT-4 RS-2 RS-2 RT-4 RS-2 RT-4 RS-2 RS-2 RT-4 RS-2 RS-2 RT-4 RS-2 RT-4 RS-2 RS-2 RT-4 RS-2 RS-2 RT-4 RS-2 RS-2 RS-2 RS-2 RS-2 RS-2 RS-2 RS-2 | 10 SOUTH CHICAGO | Verified Verified Verified Partially Verified Unverified | 7/9/2002 - 8/16/1972 |
| 26-05-105-044-0000 26-07-161-016-00000 26-07-161-016-000000 21-31-422-035-00000 21-31-422-035-00000 25-06-225-012-00000 26-06-225-012-00000 26-06-225-024-00000 26-05-108-025-00000 26-05-109-028-00000 26-05-109-028-00000 26-05-109-028-00000 26-05-109-032-00000 26-05-103-015-00000 26-05-103-015-00000 26-05-103-015-000000 26-05-103-015-0000000000000000000000000000 | 3320 E 90TH ST 10037 S COMMERCIAL AVE 3329 E 91ST ST 2810 E 87TH ST 2818 E 87TH ST 2818 E 87TH ST 2818 E 87TH ST 2818 E 87TH ST 9004 S BALTIMORE AVE 9114 S BALTIMORE AVE 9136 S BALTIMORE AVE 9036 S BALTIMORE AVE 9036 S BUFFALO AVE 9036 S BUFFALO AVE 9030 E 91ST ST 3310 E 91ST ST 3310 E 91ST ST 3240 E 99TH ST 3240 E 99TH ST 8835 S BUFFALO AVE 8837 S BUFFALO AVE 8837 S BUFFALO AVE 8837 S BUFFALO AVE 8837 S BUFFALO AVE 8939 S BALTIMORE AVE 8931 S BALTIMORE AVE 8931 S BALTIMORE AVE 8931 S BALTIMORE AVE 8939 S BRANDON AVE 8942 S BURLEY AVE 8942 S BURLEY AVE 8942 S BURLEY AVE 8942 S BURLEY AVE 8943 S BUFFALO AVE 8337 S BURFALO AVE 8343 S BUFFALO AVE 8343 S BURLEY AVE 9006 S 93RD ST 9016 S SMARLEY AVE 9038 E 93TH ST 10730 S TORRENCE AVE 9335 S BALTIMORE AVE 9335 S BALTIMORE AVE 9362 S BRANDON AVE 12601 S COMMERCIAL AVE 9118 S BUFFALO AVE | Owned by City Ow | | RS-2 RS-2 RS-2 RS-2 RS-2 RT-4 RT-3.5 RS-3 RS-2 RT-3.5 RT-3.5 RT-3.5 RT-3.5 RT-3.5 RT-4 RT-4 RT-4 RT-4 RT-4 RS-2 RT-4 RT-4 RS-2 RT-4 RS-2 RT-4 RS-2 RT-4 RS-2 RT-4 RS-2 RT-4 RS-2 RT-4 RS-2 RT-4 RS-2 RT-4 RS-2 RT-4 RS-2 RT-4 RS-2 RT-4 RS-2 RT-4 RS-2 RT-4 RS-2 RT-4 RS-2 RT-4 RS-2 RT-4 RS-2 RT-4 RS-2 RS-2 RT-4 RS-2 RT-4 RS-2 RT-4 RS-2 RS-2 RT-4 RS-2 RT-4 RS-2 RT-4 RS-2 RS-2 RT-4 RS-2 RT-4 RS-2 RT-4 RS-2 RS-2 RT-4 RS-2 RT-4 RS-2 RT-4 RS-2 RT-4 RS-2 RT-4 RS-2 RT-4 RT-4 RS-2 RT-4 RT-4 RS-2 RT-4 RT-4 RS-2 RT-4 RT-4 RT-4 RS-2 RT-4 RT-4 RT-4 RT-4 RT-4 RT-4 RS-2 RT-4 RT-4 RT-4 RT-4 RT-4 RS-2 RT-4 RT-4 RT-4 RT-4 RT-4 RT-4 RT-4 RT-4 | 10 SOUTH CHICAGO | Verified Verified Verified Partially Verified Unverified | 7/9/2002 - 8/16/1972 |
| 26-05-105-044-0000 26-07-161-016-0000 26-07-161-016-0000 21-31-422-035-0000 21-31-422-035-0000 21-31-422-035-0000 26-06-225-017-0000 26-06-225-017-0000 26-06-225-017-0000 26-05-102-034-0000 26-05-109-028-0000 26-05-109-028-0000 26-05-109-028-0000 26-05-103-014-0000 26-05-103-014-0000 26-05-103-014-0000 26-05-103-018-0000 26-05-103-018-0000 26-06-219-007-0000 26-06-219-007-0000 26-06-219-018-0000 26-06-219-018-0000 26-06-219-018-0000 26-06-219-018-0000 26-06-219-018-0000 26-06-219-018-0000 26-05-113-027-0000 26-05-113-037-0000 26-05-113-037-0000 26-05-113-037-0000 26-05-106-001-0000 21-32-201-019-0000 21-32-201-019-0000 21-32-205-002-0000 21-32-205-002-0000 21-31-205-002-0000 21-31-205-002-0000 21-31-205-002-0000 21-31-205-002-0000 21-31-205-002-0000 21-31-205-002-0000 21-31-205-002-0000 21-31-205-002-0000 21-31-27-038-0000 26-06-413-037-0000 26-06-419-011-0000 26-06-419-017-0000 26-06-419-007-0000 26-06-419-007-0000 26-06-419-007-0000 26-06-419-007-0000 26-06-419-007-0000 26-06-419-007-0000 26-06-419-007-0000 26-06-419-007-0000 26-06-419-007-0000 26-06-419-007-0000 26-06-419-007-0000 26-06-419-007-0000 26-06-419-007-0000 26-06-419-007-0000 26-06-419-007-0000 26-06-419-007-0000 26-06-419-007-0000 | 3320 E 90TH ST 10037 S COMMERCIAL AVE 3329 E 91ST ST 2810 E 87TH ST 2818 E 87TH ST 2818 E 87TH ST 2818 E 87TH ST 2818 E 87TH ST 9004 S BALTIMORE AVE 9114 S BALTIMORE AVE 9036 S BALTIMORE AVE 9036 S BALTIMORE AVE 9036 S BUFFALO AVE 9036 S BUFFALO AVE 90300 E 91ST ST 3310 E 91ST ST 3310 E 91ST ST 3240 E 89TH ST 8833 S BUFFALO AVE 8834 S BUFFALO AVE 8939 S BALTIMORE AVE 8939 S BALTIMORE AVE 8939 S BALTIMORE AVE 8939 S BRANDON AVE 8939 S BRANDON AVE 8942 S BURLEY AVE 9342 S BURLEY AVE 9342 S BURLEY AVE 9342 S BURLEY AVE 9343 S BUFFALO AVE 8343 S BUFFALO AVE 8343 S BUFFALO AVE 8343 S BUFFALO AVE 8343 S BUFFALO AVE 13637 S COMMERCIAL AVE 8343 S BUFFALO AVE 13645 S BALTIMORE AVE 8403 S BUFFALO AVE 13645 S BALTIMORE AVE 8403 S BUFFALO AVE 13645 S BALTIMORE AVE 9360 S BURLEY AVE 9375 S BURLEY AVE 9384 S BUFFALO AVE 9385 S BURLEY AVE 9385 S BURLEY AVE 9385 S BURLEY AVE 9385 S BALTIMORE AVE 9385 S BALTIMORE AVE 9385 S BALTIMORE AVE 9362 S BRANDON AVE 1185 S BAKER AVE 8415 S BAKER AVE | Owned by City Ow | | RS-2 RS-2 RS-2 RS-2 RS-2 RT-4 B1-5 RT-3.5 RS-3 RS-2 RT-3.5 RT-3.5 RT-3.5 RT-3.5 RT-4 RT-4 RT-4 RT-4 RT-4 RT-4 RT-4 RT-4 | 10 SOUTH CHICAGO | Verified Verified Verified Partially Verified Unverified | 7/9/2002 - 8/16/1972 |
| 26-05-105-044-0000 26-07-161-016-0000 26-07-161-016-00000 21-31-422-035-00000 21-31-422-035-00000 21-31-422-035-00000 25-06-225-0112-00000 26-06-225-0112-00000 26-05-108-025-00000 26-05-108-025-00000 26-05-109-028-00000 26-05-109-028-00000 26-05-109-028-00000 26-05-109-0109-000000 26-05-109-0109-000000 26-05-103-0115-00000 26-05-103-0115-00000 26-05-103-0115-00000 26-06-219-007-00000 26-06-219-007-00000 26-06-219-007-00000 26-06-219-007-000000000000000000000000000000000 | 3320 E 90TH ST 10037 S COMMERCIAL AVE 3329 E 91ST ST 2810 E 87TH ST 2810 E 87TH ST 2818 E 87TH ST 2818 E 87TH ST 9004 S BALTIMORE AVE 9114 S BALTIMORE AVE 9036 S BALTIMORE AVE 9036 S BALTIMORE AVE 9036 S BALTIMORE AVE 9036 S BUFFALO AVE 3300 E 91ST ST 3310 E 91ST ST 3240 E 89TH ST 8835 S BUFFALO AVE 8833 S BUFFALO AVE 8929 S BALTIMORE AVE 8931 S BALTIMORE AVE 8931 S BALTIMORE AVE 8931 S BALTIMORE AVE 8935 S BALTIMORE AVE 8935 S BALTIMORE AVE 8936 S BURLEY AVE 9136 S BURLEY AVE 9136 S BURLEY AVE 9136 S MACKINAW AVE 8337 S BURLEY AVE 9136 S BURLEY AVE 9138 S BUFFALO AVE 8434 S BUFFALO AVE 8435 S BURLEY AVE 9238 S BURLEY AVE 9365 S BALTIMORE AVE 9405 S BURFALO AVE 9405 S BURFALO AVE 9415 S BAKER AVE 9411 S BURLEY AVE | Owned by City Ow | | RS-2 RS-2 RS-2 RS-2 RS-2 RT-4 RT-4 RT-3.5 RS-3 RS-2 RT-3.5 RT-3.5 RT-3.5 RT-3.5 RT-4 RT-4 RT-4 RT-4 RT-4 RT-4 RT-4 RT-4 | 10 SOUTH CHICAGO | Verified Verified Verified Partially Verified Unverified | 7/9/2002 - 8/16/1972 |
| 26-05-105-044-0000 26-07-161-016-0000 21-31-422-035-0000 21-31-422-035-0000 21-31-422-035-0000 25-06-225-017-0000 26-06-225-017-0000 26-06-225-017-0000 26-05-108-025-0000 26-05-108-025-0000 26-05-108-025-0000 26-05-103-014-0000 26-05-103-014-0000 26-05-103-015-0000 26-05-103-015-0000 26-05-103-015-0000 26-06-219-007-0000 26-06-219-007-0000 26-06-219-016-0000 26-06-219-016-0000 26-06-220-015-0000 26-06-220-015-0000 26-06-220-015-0000 26-06-220-015-0000 26-06-220-015-0000 26-06-220-015-0000 26-05-113-010-0000 26-05-113-010-0000 21-32-205-010-0000 26-05-113-010-0000 21-32-205-015-0000 21-32-205-015-0000 21-32-205-015-0000 21-31-010-0000 21-31-010-0000 21-31-010-0000 21-31-010-0000 21-31-010-0000 21-31-010-0000 21-31-010-0000 21-31-010-0000 21-31-010-0000 21-31-010-0000 21-31-010-0000 21-31-010-0000 21-31-010-0000 21-31-010-0000 21-31-010-0000 21-31-010-0000 21-31-010-0000 21-31-010-0000 21-31-010-0000 21-31-010-0000 21-31-010-0000 21-31-010-0000 21-31-010-0000 21-31-010-0000 21-31-010-0000 21-31-010-0000 21-31-010-0000 21-31-010-0000 21-31-010-0000 21-31-010-0000 21-31-010-0000 21-31-010-0000 21-31-010-0000 21-31-010-0000 21-31-010-0000 21-31-010-0000 21-31-010-0000 21-31-010-0000 21-31-010-0000 21-31-010-0000 21-31-010-0000 21-31-010-0000 21-31-010-0000 21-31-010-0000 21-31-010-0000 | 3320 E 90TH ST 10037 S COMMERCIAL AVE 3329 E 91ST ST 2810 E 87TH ST 2818 E 87TH ST 2818 E 87TH ST 2818 E 87TH ST 2818 E 87TH ST 9004 S BALTIMORE AVE 9114 S BALTIMORE AVE 9134 S BALTIMORE AVE 9036 S BALTIMORE AVE 9036 S BUFFALO AVE 9036 S BUFFALO AVE 9030 E 91ST ST 3310 E 91ST ST 3310 E 91ST ST 3240 E 99TH ST 3240 E 99TH ST 8835 S BUFFALO AVE 8837 S BUFFALO AVE 8837 S BUFFALO AVE 8837 S BUFFALO AVE 8837 S BUFFALO AVE 8939 S BALTIMORE AVE 8939 S BALTIMORE AVE 8931 S BALTIMORE AVE 8939 S BALTIMORE AVE 8939 S BRANDON AVE 8942 S BURLEY AVE 8942 S BURLEY AVE 312 E 92ND ST 8901 S MACKINAW AVE 3312 E 92ND ST 8901 S MACKINAW AVE 3312 E 92ND ST 8901 S MACKINAW AVE 8343 S BUFFALO AVE 8443 S BUFFALO AVE 8443 S BUFFALO AVE 8443 S BUFFALO AVE 8408 S BUFFALO AVE 8408 S BUFFALO AVE 8408 S BUFFALO AVE 8408 S BUFFALO AVE 8108 E 92ND ST 9216 S BURLEY AVE 9038 E 97TH ST 10730 S TORRENCE AVE 9335 S BURLEY AVE 9335 S BURLEY AVE | Owned by City Ow | | RS-2 RS-2 RS-2 RS-2 B3-2 B3-2 RT-4 RT-3 RS-2 RS-2 RS-2 RT-3.5 RT-3.5 RT-3.5 RT-3.5 RT-4 RT-4 RT-4 RT-4 RT-4 RT-4 RT-4 RT-4 | 10 SOUTH CHICAGO | Verified Verified Verified Partially Verified Unverified | 7/9/2002 - 8/16/1972 |
| 26-05-105-044-0000 26-07-161-016-00000 26-07-161-016-000000 21-31-422-035-00000 21-31-422-035-00000 21-31-422-038-00000 26-06-225-0112-00000 26-06-225-0112-00000 26-05-102-034-00000 26-05-102-034-00000 26-05-103-00000000000000000000000000000000 | 3320 E 90TH ST 10037 S COMMERCIAL AVE 3329 E 91ST ST 2810 E 87TH ST 2818 E 881TH AVE 2828 S BUFFALO AVE 2818 S S BUFFALO AVE 2810 E 281TH ST 2840 E 287TH ST 2841 E 287TH ST 2842 E 287TH ST 2843 E 287TH ST 2844 S BUFFALO AVE 2843 S BUFFALO AVE 2843 S BUFFALO AVE 2844 S BUFFALO AVE 2844 S BUFFALO AVE 2844 S BUFFALO AVE 2845 S BURLEY AVE 2846 S BUFFALO AVE 2856 S BURLEY AVE 2936 S BURLEY | Owned by City Ow | | RS-2 RS-2 RS-2 RS-2 RS-2 RT-4 B1-5 RT-3.5 RS-3 RS-2 RT-3.5 RT-3.5 RT-3.5 RT-3.5 RT-4 RT-4 RT-4 RT-4 RT-4 RT-4 RT-4 RT-4 | 10 SOUTH CHICAGO | Verified Verified Verified Partially Verified Unverified | 7/9/2002 - 8/16/1972 |
| 26-05-105-044-0000 26-07-161-016-00000 26-07-161-016-000000 21-31-422-035-00000 21-31-422-035-00000 21-31-422-035-00000 26-06-225-0112-00000 26-06-225-0112-00000 26-06-225-012-00000 26-05-108-0025-00000 26-05-108-0025-000000 26-05-108-0025-00000000000000000000000000000000 | 3320 E 90TH ST 10037 S COMMERCIAL AVE 3329 E 91ST ST 2810 E 87TH ST 2818 E 87TH ST 2818 E 87TH ST 9004 S BALTIMORE AVE 9114 S BALTIMORE AVE 9036 S BALTIMORE AVE 9036 S BALTIMORE AVE 9036 S BALTIMORE AVE 9036 S BUFFALO AVE 9036 S BUFFALO AVE 3300 E 91ST ST 3310 E 91ST ST 3240 E 89TH ST 8835 S BUFFALO AVE 8833 S BUFFALO AVE 8931 S BALTIMORE AVE 8931 S BALTIMORE AVE 8931 S BALTIMORE AVE 8932 S BALTIMORE AVE 8935 S BALTIMORE AVE 8935 S BALTIMORE AVE 8936 S BURLEY AVE 9365 S BURLEY AVE 9365 S BURLEY AVE 9364 S BURLEY AVE 9136 S MACKINAW AVE 8337 S BURLEY AVE 9136 S MACKINAW AVE 8337 S BURLEY AVE 9136 S BURLEY AVE 9138 S BUFFALO AVE 8434 S BUFFALO AVE 8435 S BURLEY AVE 9238 S BURLEY AVE 9238 S BURLEY AVE 9238 S BURLEY AVE 9362 S BRANDON AVE 8405 S BAKER AVE 9411 S BURLEY AVE 9405 S BAKER AVE 9401 S BURLEY AVE 9405 S BAKER AVE 9411 S BURLEY AVE | Owned by City Ow | | RS-2 RS-2 RS-2 RS-2 RS-2 RT-4 RT-4 RT-3.5 RS-3 RS-2 RT-3.5 RT-3.5 RT-3.5 RT-3.5 RT-4 RT-4 RT-4 RT-4 RT-4 RT-4 RT-4 RT-4 | 10 SOUTH CHICAGO | Verified Verified Verified Verified Partially Verified Unverified | 7/9/2002 - 8/16/1972 |
| 26-05-105-044-0000 26-07-161-016-00000 26-07-161-016-000000 21-31-422-035-00000 21-31-422-035-00000 21-31-422-038-00000 26-06-225-0112-00000 26-06-225-0112-00000 26-05-102-034-00000 26-05-102-034-00000 26-05-103-00000000000000000000000000000000 | 3320 E 90TH ST 10037 S COMMERCIAL AVE 3329 E 91ST ST 2810 E 87TH ST 2818 E 881TH AVE 2828 S BUFFALO AVE 2818 S S BUFFALO AVE 2810 E 281TH ST 2840 E 287TH ST 2841 E 287TH ST 2842 E 287TH ST 2843 E 287TH ST 2844 S BUFFALO AVE 2843 S BUFFALO AVE 2843 S BUFFALO AVE 2844 S BUFFALO AVE 2844 S BUFFALO AVE 2844 S BUFFALO AVE 2845 S BURLEY AVE 2846 S BUFFALO AVE 2856 S BURLEY AVE 2936 S BURLEY | Owned by City Ow | | RS-2 RS-2 RS-2 RS-2 RS-2 RT-4 B1-5 RT-3.5 RS-3 RS-2 RT-3.5 RT-3.5 RT-3.5 RT-3.5 RT-4 RT-4 RT-4 RT-4 RT-4 RT-4 RT-4 RT-4 | 10 SOUTH CHICAGO | Verified Verified Verified Partially Verified Unverified | 7/9/2002 - 8/16/1972 |

| 26 05 400 024 0000 | 2244 5 0457 57 | Ownered by City | DC 2 | 40 COLITU CUICACO | Harris of Card | |
|------------------------------------------------------------------------------------------------------------------------------------------------------------------------------------------------------------------------------------------------------------------------------------------------------------------------------------------------------------------------------------------------------------------------------------------------------------------------------------------------------------------------------------------------------------------------------------------------------------------------------------------------------------------------------------------------------------------------------------------------------------------------------------------------------------------------------------------------------------------------------------------------------------------------------------------------------------------------------------------------------------------------------------------------------------------------------------------------------------------------------------------------------------------------------------------------------------------------------------------------------------------------------------------------------------------------------------------------------------------------------------------------------------------------------------------------------------------------------------------------------------------------------------------------------------------------------------------------------------------------------------------------------------------------------------------------------------------------------------------------------------------------------------------------------------------------------------------|----------------------------------------------------------------------------------------------------------------------------------------------------------------------------------------------------------------------------------------------------------------------------------------------------------------------------------------------------------------------------------------------------------------------------------------------------------------------------------------------------------------------------------------------------------------------------------------------------------------------------------------------------------------------------------------------------------------------------------------------------------------------------------------------------------------------------------------------------------------------------------------------------------------------------------------------------------------------------------------------------------------------------------------------------------------------------------------------------------------------------------------------------------------------------------------------------------------------------|--------------------------------------------------------------------------------------------------------------------------------------------------------------------------------------------------------------------------------------------------------------------------------------------------------------------------------------------------------------------------------------------------------------------------------------------------------------------------------------------------------------------------------------------------------------------------------------------------------------------------------------------------------------------------------------------------------------------------------------------------------------------------------------------------------------------------------------------------------------------------------------------------------------------------------------------------------------------------------------------------------------------------------------------------------------------------------------------------------------------------------------------------------------------------------------------------------------------------------------------------------------------------------------------------------------------------------------------------------------------------------------------------------------------------------------------------------------------------------------------------------------------------------------------------------------------------------------------------------------------------------------------------------------------------------------------------------------------------------------------------------------------------------------------------------------------------------------------------------------------------------------------------------------------------------------------------------------------------------------------------------------------------------------------------------------------------------------------------------------------------------|-----------------------------------------------------------------------------------------------------------------------------------------------------------------------------------------------------------------------------------------------------------------------------------------------------------------------------------------------------------------------------------------------------------------------------------------------------------------------------------------------------------------------------------------------------------------------------------------------------------------------------------------------------------------------------------------------------------------------------------------------------------------------------------------------------------------------------------------------------------------------------------------------------------------------------------------------------------------------------------------------------------------------------------------------------------------------------------------------------------------------------------------------------------------------------------------------------------------------------------------------------------------------------------------------------------------------------------------------------------------------------------------------------------------------------------------------------------------------------------------------------------------------------------------------------------------------------------------------------------------------------------------------------------------------------------------------------------------------------------------------------------------------------------------------------------------------------------------------------------------------------------------------------------------------------------------------------------------------------------------------------------------------------------------------------------------------------------------------------------------------------------------------------------------------------------------------------------------------------------------------------------------------------------------------------------------------------------------------------------------------------------------------------------------------------------------------------------------------------------------------------------------------------------------------------------------------------------------------------------------------------------------------------------------------------------------------------------------------------------------------------------------------------------------------------------------------------------------------------------------------------------------------------------------------------------------------------------------------------------------------------------------------------------------------------|--------------------------------------------------------------------------------------------------------------------------------------------------------------------------------------------------------------------------------------------------------------------------------------------------------------------------------------------------------------------------------------------------------------------------------------------------------------------------------------------------------------------------------------------------------------------------------------------------------------------------------------------------------------------------------------------------------------------------------------------------------------------------------------------------------------------------------------------------------------------------------------------------------------------------------------------------------------------------------------------------------------------------------------------------------------------------------------------------------------------------------------------------------------------------------------------------------------------------------------------------------------------------------------------------------------------------------------------------------------------------------------------------------------------------------------------------------------------------------------------------------------------------------------------------------------------------------------------------------------------------------------------------------------------------------------------------------------------------------------------------------------------------------------------------------------------------------------------------------------------------------------------------------------------------------------------------------------------------------------------------------------------------------------------------------------------------------------------------------------------------------|-----------------------------------------------------------------------------------------------------------------------------------------------------------------------------------------------------------------------------------------------------------------------------------------------------------------------------------------------------------------------------------------------------------------------------------------------------------------------------------------------------------------------------------------------------------------------------------------------------------------------------------------------------------------------------------------------------------------------------------------------------------------------------------------------------------------------------------------------------------------------------------------------|---------------------------------------|
| 26-05-109-034-0000 26-05-105-006-0000 | 3314 E 91ST ST 8915 S BUFFALO AVE | Owned by City - Owned by City - | RS-2 RT-3.5 | 10 SOUTH CHICAGO 10 SOUTH CHICAGO | Unverified Unverified | |
| 26-05-105-000-0000 | 8945 S BUFFALO AVE | Owned by City - Owned by City - | RT-3.5 | 10 SOUTH CHICAGO | Unverified | |
| 26-06-219-003-0000 | 8919 S BALTIMORE AVE | Owned by City - | RT-4 | 10 SOUTH CHICAGO | Unverified | _ |
| 26-06-219-014-0000 | 8947 S BALTIMORE AVE | Owned by City - | RT-4 | 10 SOUTH CHICAGO | Unverified | |
| 26-05-113-022-0000 | 9116 S MACKINAW AVE | Owned by City - | RS-2 | 10 SOUTH CHICAGO | Unverified | - |
| 26-05-113-033-0000 | 3304 E 92ND ST | Owned by City - | RM-5 | 10 SOUTH CHICAGO | Unverified | - |
| 26-05-113-040-0000 | 3316 E 92ND ST | Owned by City - | RM-5 | 10 SOUTH CHICAGO | Unverified | - |
| 26-06-216-032-0000 | 8932 S COMMERCIAL AVE | Owned by City - | B1-2 | 10 SOUTH CHICAGO | Unverified | - |
| 26-06-218-022-0000 26-06-403-019-0000 | 8904 S BALTIMORE AVE 9116 S HOUSTON AVE | Owned by City - | RT-4 B3-2 | 10 SOUTH CHICAGO 10 SOUTH CHICAGO | Unverified Unverified | - |
| 26-06-403-019-0000 | 3104 E 92ND ST | Owned by City - Owned by City - | C1-2 | 10 SOUTH CHICAGO | Unverified | |
| 21-32-205-018-0000 | 8447 S BURLEY AVE | Owned by City - | RT-4 | 10 SOUTH CHICAGO | Unverified | |
| 21-32-207-021-0000 | 8453 S MACKINAW AVE | Owned by City - | RT-4 | 10 SOUTH CHICAGO | Unverified | _ |
| 26-06-413-016-0000 | 9229 S BRANDON AVE | Owned by City - | RS-2 | 10 SOUTH CHICAGO | Unverified | - |
| 26-31-409-023-0000 | 13519 S BRANDON AVE | Owned by City - | B3-1 | 10 HEGEWISCH | Unverified | - |
| 21-31-410-042-0000 | 8458 S ESCANABA AVE | Owned by City - | RS-3 | 10 SOUTH CHICAGO | Verified | 6/13/2005 - |
| 21-31-408-039-0000 | 8411 S BAKER AVE | Owned by City - | RT-4A | 10 SOUTH CHICAGO | Unverified | - |
| 21-31-422-041-0000 | 2824 E 87TH ST | Owned by City - | B3-2 | 10 SOUTH CHICAGO | Unverified | - |
| 26-06-220-044-0000 | 8956 S BURLEY AVE | Owned by City - | RS-2 | 10 SOUTH CHICAGO | Unverified | - |
| 26-05-110-033-0000 26-05-101-034-0000 | 3344 E 91ST ST | Owned by City - Owned by City - | RS-2 RS-2 | 10 SOUTH CHICAGO 10 SOUTH CHICAGO | Unverified Unverified | - |
| 26-05-102-024-0000 | 3300 E 88TH ST 8802 S BUFFALO AVE | Owned by City - | RT-3.5 | 10 SOUTH CHICAGO | Unverified | |
| 26-06-202-002-0000 | 8705 S EXCHANGE AVE | Owned by City - | B3-2 | 10 SOUTH CHICAGO | Unverified | - |
| 26-05-102-035-0000 | 8830 S BUFFALO AVE | Owned by City - | RT-3.5 | 10 SOUTH CHICAGO | Unverified | _ |
| 26-05-109-030-0000 | 3306 E 91ST ST | Owned by City - | RS-2 | 10 SOUTH CHICAGO | Unverified | |
| 26-05-103-021-0000 | 8851 S BUFFALO AVE | Owned by City - | RT-3.5 | 10 SOUTH CHICAGO | Unverified | |
| 26-06-219-006-0000 | 8925 S BALTIMORE AVE | Owned by City - | RT-4 | 10 SOUTH CHICAGO | Unverified | - |
| 26-06-219-015-0000 | 8951 S BALTIMORE AVE | Owned by City - | RT-4 | 10 SOUTH CHICAGO | Unverified | - |
| 26-06-219-017-0000 | 8959 S BALTIMORE AVE | Owned by City - | RT-4 | 10 SOUTH CHICAGO | Unverified | - |
| 26-06-220-018-0000 | 8945 S BRANDON AVE | Owned by City - | RT-4 | 10 SOUTH CHICAGO | Unverified | - |
| 26-06-220-030-0000 | 8924 S BURLEY AVE | Owned by City - | RS-2 | 10 SOUTH CHICAGO | Unverified | - |
| 26-05-113-036-0000 | 3310 E 92ND ST | Owned by City - | RM-5 | 10 SOUTH CHICAGO | Unverified | - |
| 26-05-114-006-0000 | 9109 S MACKINAW AVE | Owned by City - Owned by City - | RS-2 | 10 SOUTH CHICAGO 10 SOUTH CHICAGO | Unverified Unverified | - |
| 26-05-105-045-0000 26-06-218-031-0000 | 3322 E 90TH ST 8924 S BALTIMORE AVE | Owned by City - Owned by City - | RS-2 RT-4 | 10 SOUTH CHICAGO | Unverified | - |
| 26-05-100-012-0000 | 8735 S BURLEY AVE | Owned by City - | RT-4 | 10 SOUTH CHICAGO | Unverified | |
| 26-18-207-030-0000 | 10714 S GREEN BAY AVE | Owned by City - | RS-2 | 10 EAST SIDE | Unverified | _ |
| 26-18-216-002-0000 | 10903 S BUFFALO AVE | Owned by City - | RS-2 | 10 EAST SIDE | Unverified | _ |
| 21-32-202-007-0000 | 8319 S BUFFALO AVE | Owned by City - | RT-4 | 10 SOUTH CHICAGO | Unverified | _ |
| 21-32-204-037-0000 | 8434 S BURLEY AVE | Owned by City - | RT-4 | 10 SOUTH CHICAGO | Unverified | |
| 21-32-204-040-0000 | 8440 S BURLEY AVE | Owned by City - | RT-4 | 10 SOUTH CHICAGO | Unverified | - |
| 26-31-210-002-0000 | 13105 S BRANDON AVE | Owned by City - | RS-3 | 10 HEGEWISCH | Unverified | - |
| 26-06-227-027-0000 | 9028 S BURLEY AVE | Owned by City - | RS-2 | 10 SOUTH CHICAGO | Unverified | - |
| 21-32-205-015-0000 | 8439 S BURLEY AVE | Owned by City - | RT-4 | 10 SOUTH CHICAGO | Unverified | - |
| 26-06-412-030-0000 | 3134 E 93RD ST | Owned by City - | M1-2 | 10 SOUTH CHICAGO | Unverified | - |
| 26-08-121-031-0000 | 10120 S EWING AVE | Owned by City - | B3-1 | 10 EAST SIDE | Unverified | - |
| 21-31-428-003-0000 | 8607 S BALTIMORE AVE | Owned by City - | RS-3 | 10 SOUTH CHICAGO | Unverified | - |
| 21-31-428-004-0000 | 8609 S BALTIMORE AVE | Owned by City - | RS-3 | 10 SOUTH CHICAGO | Unverified | - |
| | OF 27 C ECCANIADA AVE | Ourned by City | DC 2 | | Monified | 12/12/2016 |
| 21-31-418-014-0000 | 8537 S ESCANABA AVE 9812 S EWING AVE | Owned by City - | RS-3 POS-2 | 10 SOUTH CHICAGO | Verified Unverified | 12/13/2016 - |
| 26-08-102-028-0000 | 9812 S EWING AVE | Owned by City - | POS-2 | 10 SOUTH CHICAGO 10 EAST SIDE | Unverified | - |
| 26-08-102-028-0000 26-06-419-028-0000 | 9812 S EWING AVE 9370 S BRANDON AVE | Owned by City - Owned by City - | POS-2 RS-2 | 10 SOUTH CHICAGO 10 EAST SIDE 10 SOUTH CHICAGO | Unverified Partially Verified | 9/20/1969 - |
| 26-08-102-028-0000 26-06-419-028-0000 26-30-306-029-0000 | 9812 S EWING AVE 9370 S BRANDON AVE 12609 S EXCHANGE AVE | Owned by City - Owned by City - Owned by City - | POS-2 RS-2 RS-2 | 10 SOUTH CHICAGO 10 EAST SIDE 10 SOUTH CHICAGO 10 SOUTH DEERING | Unverified Partially Verified Verified | - |
| 26-08-102-028-0000 26-06-419-028-0000 | 9812 S EWING AVE 9370 S BRANDON AVE | Owned by City - Owned by City - Owned by City - | POS-2 RS-2 | 10 SOUTH CHICAGO 10 EAST SIDE 10 SOUTH CHICAGO | Unverified Partially Verified | 9/20/1969 - 11/30/1999 - |
| 26-08-102-028-0000 26-06-419-028-0000 26-30-306-029-0000 26-05-101-042-0000 | 9812 S EWING AVE 9370 S BRANDON AVE 12609 S EXCHANGE AVE 3320 E 88TH ST | Owned by City - Owned by City - Owned by City - Owned by City - | POS-2 RS-2 RS-2 RS-2 | 10 SOUTH CHICAGO 10 EAST SIDE 10 SOUTH CHICAGO 10 SOUTH DEERING 10 SOUTH CHICAGO | Unverified Partially Verified Verified Partially Verified | 9/20/1969 - 11/30/1999 - |
| 26-08-102-028-0000 26-06-419-028-0000 26-30-306-029-0000 26-05-101-042-0000 21-31-422-037-0000 | 9812 S EWING AVE 9370 S BRANDON AVE 12609 S EXCHANGE AVE 3320 E 88TH ST 2814 E 87TH ST | Owned by City - | POS-2 RS-2 RS-2 RS-2 B3-2 | 10 SOUTH CHICAGO 10 EAST SIDE 10 SOUTH CHICAGO 10 SOUTH DEERING 10 SOUTH CHICAGO 10 SOUTH CHICAGO | Unverified Partially Verified Verified Partially Verified Unverified | 9/20/1969 - 11/30/1999 - |
| 26-08-102-028-0000 26-06-419-028-0000 26-30-306-029-0000 26-05-101-042-0000 21-31-422-037-0000 21-31-422-039-0000 26-31-403-013-0000 26-05-310-018-0000 | 9812 S EWING AVE 9370 S BRANDON AVE 12609 S EXCHANGE AVE 3320 E 887H ST 2814 E 87TH ST 2820 E 87TH ST 13435 S BRANDON AVE 9547 S EWING AVE | Owned by City - | POS-2 RS-2 RS-2 RS-2 B3-2 B3-2 RT-4 C1-2 | 10 SOUTH CHICAGO 10 EAST SIDE 10 SOUTH CHICAGO 10 SOUTH DEERING 10 SOUTH CHICAGO 10 SOUTH CHICAGO 10 SOUTH CHICAGO 10 HOEGEWISCH 10 EAST SIDE | Unverified Partially Verified Verified Partially Verified Unverified Unverified Verified Unverified | 9/20/1969 - 11/30/1999 - - - |
| 26-08-102-028-0000 26-06-419-028-0000 26-30-306-029-0000 26-05-101-042-0000 21-31-422-037-0000 21-31-422-039-0000 26-31-403-013-0000 26-05-310-018-0000 26-05-108-012-0000 | 9812 S EWING AVE 12609 S EXCHANGE AVE 1320 E 88TH ST 2814 E 87TH ST 2820 E 87TH ST 13435 S BRANDON AVE 9547 S EWING AVE | Owned by City | POS-2 RS-2 RS-2 RS-2 B3-2 B3-2 RT-4 C1-2 RS-3 | 10 SOUTH CHICAGO 10 EAST SIDE 10 SOUTH CHICAGO 10 HEGEWISCH 10 EAST SIDE 10 SOUTH CHICAGO | Unverified Partially Verified Verified Partially Verified Unverified Unverified Unverified Unverified | 9/20/1969 - 11/30/1999 - - - |
| 26-08-102-028-0000 26-06-419-028-0000 26-03-036-029-0000 26-05-101-042-0000 21-31-422-037-0000 21-31-422-039-0000 26-31-403-013-0000 26-05-310-018-0000 26-05-108-012-0000 26-05-110-008-0000 | 9812 S EWING AVE 9370 S BRANDON AVE 12609 S EXCHANGE AVE 3320 E 88TH ST 2814 E 87TH ST 12820 E 87TH ST 13435 S BRANDON AVE 9547 S EWING AVE 9027 S BURLEY AVE | Owned by City | POS-2 RS-2 RS-2 RS-2 B3-2 B3-2 RT-4 C1-2 RS-3 RS-2 | 10 SOUTH CHICAGO 10 EAST SIDE 10 SOUTH CHICAGO 10 HEGEWISCH 10 EAST SIDE 10 SOUTH CHICAGO 10 SOUTH CHICAGO | Unverified Partially Verified Verified Partially Verified Unverified Unverified Verified Unverified Unverified Unverified Unverified Unverified | 9/20/1969 - 11/30/1999 - - - |
| 26-08-102-028-0000 26-06-419-028-0000 26-03-03-06-029-0000 26-05-101-042-0000 21-31-422-037-0000 21-31-422-039-0000 26-31-403-013-0000 26-05-310-018-0000 26-05-108-012-0000 26-05-108-012-0000 26-05-101-035-0000 | 9812 S EWING AVE 9370 S BRANDON AVE 12609 S EXCHANGE AVE 3320 E 88TH ST 2814 E 87TH ST 2820 E 87TH ST 13435 S BRANDON AVE 9547 S EWING AVE 9027 S BURLEY AVE 3025 S MACKINAW AVE 3304 E 88TH ST | Owned by City | POS-2 RS-2 RS-2 RS-2 B3-2 B3-2 RT-4 C1-2 RS-3 RS-2 RS-2 | 10 SOUTH CHICAGO 10 FAST SIDE 10 SOUTH CHICAGO 10 SOUTH DEERING 10 SOUTH CHICAGO 10 SOUTH CHICAGO 10 SOUTH CHICAGO 10 SOUTH CHICAGO 10 HEGEWISCH 10 EAST SIDE 10 SOUTH CHICAGO 10 SOUTH CHICAGO 10 SOUTH CHICAGO | Unverified Partially Verified Verified Partially Verified Unverified Unverified Unverified Unverified Unverified Unverified Unverified Unverified Unverified | 9/20/1969 - 11/30/1999 - - - |
| 26-08-102-028-0000 26-06-419-028-0000 26-03-306-029-0000 26-05-101-042-0000 21-31-422-037-0000 21-31-422-039-0000 26-31-403-013-0000 26-05-310-018-0000 26-05-110-008-0000 26-05-101-035-0000 26-05-101-035-0000 26-05-101-035-0000 | 9812 S EWING AVE 9370 S BRANDON AVE 12609 S EXCHANGE AVE 3320 E 88TH ST 2814 E 87TH ST 2820 E 87TH ST 13435 S BRANDON AVE 9547 S EWING AVE 9027 S BURLEY AVE 9025 S MACKINAW AVE 3304 E 88TH ST 8845 S BURLEY AVE | Owned by City | POS-2 RS-2 RS-2 RS-2 B3-2 B3-2 RT-4 C1-2 RS-3 RS-2 RS-2 RT-4 | 10 SOUTH CHICAGO 10 EAST SIDE 10 SOUTH CHICAGO 10 HEGEWISCH 10 EAST SIDE 10 SOUTH CHICAGO | Unverified Partially Verified Verified Partially Verified Unverified | 9/20/1969 - 11/30/1999 - - - |
| 26-08-102-028-0000 26-06-419-028-0000 26-03-036-029-0000 26-05-101-042-0000 21-31-422-037-0000 21-31-422-039-0000 26-03-1403-013-0000 26-05-310-018-0000 26-05-101-008-0000 26-05-101-035-0000 26-05-102-018-0000 26-05-102-018-0000 | 9812 S EWING AVE 9370 S BRANDON AVE 12609 S EXCHANGE AVE 3320 E 88TH ST 2814 E 87TH ST 12815 S BRANDON AVE 9547 S EWING AVE 9027 S BURLEY AVE 9025 S MACKINAW AVE 3304 E 88TH ST 8845 S BURLEY AVE 8800 S BUFFALO AVE | Owned by City | POS-2 RS-2 RS-2 RS-2 B3-2 B3-2 RT-4 C1-2 RS-3 RS-2 RS-2 RT-4 RT-3.5 | 10 SOUTH CHICAGO 10 EAST SIDE 10 SOUTH CHICAGO 10 HEGEWISCH 10 EAST SIDE 10 SOUTH CHICAGO | Unverified Partially Verified Verified Partially Verified Unverified | 9/20/1969 - 11/30/1999 - - - |
| 26-08-102-028-0000 26-06-419-028-0000 26-03-036-029-0000 26-05-101-042-0000 21-31-422-037-0000 21-31-422-039-0000 26-03-101-018-0000 26-05-310-018-0000 26-05-108-012-0000 26-05-101-008-0000 26-05-101-008-0000 26-05-102-018-0000 26-05-102-018-0000 26-05-102-018-0000 26-05-102-018-0000 | 9812 S EWING AVE 9370 S BRANDON AVE 12609 S EXCHANGE AVE 3320 E 88TH ST 2814 E 87TH ST 2820 E 87TH ST 13435 S BRANDON AVE 9547 S EWING AVE 9027 S BURLEY AVE 3304 E 88TH ST 8845 S BURLEY AVE 8805 S BUFFALO AVE | Owned by City | POS-2 RS-2 RS-2 RS-2 B3-2 B3-2 RT-4 C1-2 RS-3 RS-2 RS-2 RT-4 RT-4, RT-3.5 | 10 SOUTH CHICAGO 10 EAST SIDE 10 SOUTH CHICAGO 10 SOUTH DEERING 10 SOUTH CHICAGO 10 SOUTH CHICAGO 10 SOUTH CHICAGO 10 SOUTH CHICAGO 10 HEGEWISCH 10 EAST SIDE 10 SOUTH CHICAGO | Unverified Partially Verified Verified Partially Verified Unverified | 9/20/1969 - 11/30/1999 - - - |
| 26-08-102-028-0000 26-06-419-028-0000 26-03-036-029-0000 26-05-101-042-0000 21-31-422-037-0000 21-31-422-039-0000 26-03-1403-013-0000 26-05-310-018-0000 26-05-101-008-0000 26-05-101-035-0000 26-05-102-018-0000 26-05-102-018-0000 | 9812 S EWING AVE 9370 S BRANDON AVE 12609 S EXCHANGE AVE 3320 E 88TH ST 2814 E 87TH ST 12815 S BRANDON AVE 9547 S EWING AVE 9027 S BURLEY AVE 9025 S MACKINAW AVE 3304 E 88TH ST 8845 S BURLEY AVE 8800 S BUFFALO AVE | Owned by City | POS-2 RS-2 RS-2 RS-2 B3-2 B3-2 RT-4 C1-2 RS-3 RS-2 RS-2 RT-4 RT-3.5 | 10 SOUTH CHICAGO 10 EAST SIDE 10 SOUTH CHICAGO 10 HEGEWISCH 10 EAST SIDE 10 SOUTH CHICAGO | Unverified Partially Verified Verified Partially Verified Unverified | 9/20/1969 - 11/30/1999 - - - |
| 26-08-102-028-0000 26-06-419-028-0000 26-03-306-029-0000 26-05-101-042-0000 21-31-422-037-0000 21-31-422-039-0000 26-05-310-018-0000 26-05-310-018-0000 26-05-108-012-0000 26-05-101-0038-0000 26-05-102-018-0000 26-05-102-018-0000 26-05-102-018-0000 26-05-102-018-0000 26-05-102-033-0000 26-05-102-038-0000 | 9812 S EWING AVE 9370 S BRANDON AVE 12609 S EXCHANGE AVE 3320 E 88TH ST 2814 E 87TH ST 2814 E 87TH ST 13435 S BRANDON AVE 9547 S EWING AVE 9027 S BURLEY AVE 9025 S MACKINAW AVE 3304 E 88TH ST 8845 S BURLEY AVE 8800 S BUFFALO AVE 8824 S BUFFALO AVE 8838 S BUFFALO AVE | Owned by City | POS-2 RS-2 RS-2 RS-2 B3-2 B3-2 RT-4 C1-2 RS-3 RS-2 RS-2 RT-4 RT-3.5 RT-3.5 | 10 SOUTH CHICAGO 10 EAST SIDE 10 SOUTH CHICAGO 10 HEGEWISCH 10 EAST SIDE 10 SOUTH CHICAGO | Unverified Partially Verified Verified Partially Verified Unverified | 9/20/1969 - 11/30/1999 - - - |
| 26-08-102-028-0000 26-06-419-028-0000 26-03-036-029-0000 26-05-101-042-0000 21-31-422-037-0000 21-31-422-039-0000 26-05-310-018-0000 26-05-310-018-0000 26-05-101-035-0000 26-05-101-035-0000 26-05-102-033-0000 26-05-102-033-0000 26-05-102-038-0000 26-05-1038-0000 26-05-1038-0000 | 9812 S EWING AVE 9370 S BRANDON AVE 12609 S EXCHANGE AVE 3320 E 88TH ST 2814 E 87TH ST 12814 E 87TH ST 13435 S BRANDON AVE 9547 S EWING AVE 9027 S BURLEY AVE 9025 S MACKINAW AVE 3304 E 88TH ST 8845 S BURLEY AVE 8800 S BUFFALO AVE 8824 S BUFFALO AVE 8838 S BUFFALO AVE | Owned by City | POS-2 RS-2 RS-2 RS-2 B3-2 B3-2 RT-4 C1-2 RS-3 RS-2 RS-2 RT-4 RT-3.5 RT-3.5 RT-3.5 | 10 SOUTH CHICAGO 10 EAST SIDE 10 SOUTH CHICAGO 10 HEGEWISCH 10 EAST SIDE 10 SOUTH CHICAGO | Unverified Partially Verified Verified Partially Verified Unverified | 9/20/1969 - 11/30/1999 - - - |
| 26-08-102-028-0000 26-06-419-028-0000 26-03-036-029-0000 26-05-101-042-0000 21-31-422-037-0000 21-31-422-039-0000 26-05-310-018-0000 26-05-310-018-0000 26-05-101-035-0000 26-05-101-035-0000 26-05-102-033-0000 26-05-102-033-0000 26-05-103-031-0000 26-05-103-031-0000 26-05-103-031-0000 26-05-103-038-0000 26-05-103-038-0000 26-05-103-038-0000 26-05-103-038-0000 26-05-103-038-0000 | 9812 S EWING AVE 9370 S BRANDON AVE 12609 S EXCHANGE AVE 3320 E 88TH ST 2814 E 87TH ST 13435 S BRANDON AVE 9547 S EWING AVE 9027 S BURLEY AVE 9025 S MACKINAW AVE 3304 E 88TH ST 8845 S BURLEY AVE 8800 S BUFFALO AVE 8824 S BUFFALO AVE 8834 S BUFFALO AVE 8841 S BUFFALO AVE 8841 S BUFFALO AVE 8851 S BUFFALO AVE 8851 S BUFFALO AVE 8851 S BUFFALO AVE 8851 S BUFFALO AVE | Owned by City | POS-2 RS-2 RS-2 RS-2 B3-2 RT-4 C1-2 RS-3 RS-2 RT-4 RT-3.5 RT-3.5 RT-3.5 RT-3.5 RT-3.5 RT-3.5 RT-3.5 | 10 SOUTH CHICAGO 10 EAST SIDE 10 SOUTH CHICAGO 10 SOUTH DEERING 10 SOUTH CHICAGO | Unverified Partially Verified Verified Partially Verified Unverified | 9/20/1969 - 11/30/1999 - - - |
| 26-08-102-028-0000 26-06-149-028-0000 26-05-101-042-0000 21-31-422-037-0000 21-31-422-039-0000 26-31-403-013-0000 26-05-310-018-0000 26-05-310-018-0000 26-05-101-008-0000 26-05-102-018-0000 26-05-102-018-0000 26-05-102-018-0000 26-05-102-018-0000 26-05-102-018-0000 26-05-103-017-0000 26-05-103-017-0000 26-05-103-017-0000 26-05-103-017-0000 26-05-103-017-0000 26-05-105-001-00000 26-05-105-001-00000 26-05-105-001-00000 | 9812 S EWING AVE 9370 S BRANDON AVE 12609 S EXCHANGE AVE 3320 E 88TH ST 2814 E 87TH ST 2820 E 87TH ST 13435 S BRANDON AVE 9547 S EWING AVE 9027 S BURLEY AVE 9025 S MACKINAW AVE 3304 E 88TH ST 8845 S BURLEY AVE 8800 S BUFFALO AVE 8838 S BUFFALO AVE 8838 S BUFFALO AVE 8838 S BUFFALO AVE 8841 S BUFFALO AVE 8841 S BUFFALO AVE 8855 S BUFFALO AVE 8855 S BUFFALO AVE | Owned by City | POS-2 RS-2 RS-2 RS-2 B3-2 RT-4 C1-2 RS-3 RS-2 RS-2 RT-4 RT-3.5 RT-3.5 RT-3.5 RT-3.5 RT-3.5 | 10 SOUTH CHICAGO 10 EAST SIDE 10 SOUTH CHICAGO 10 SOUTH DEERING 10 SOUTH CHICAGO | Unverified Partially Verified Verified Partially Verified Unverified | 9/20/1969 - 11/30/1999 - - - |
| 26-08-102-028-0000 26-06-419-028-0000 26-03-306-029-0000 26-05-101-042-0000 21-31-422-037-0000 21-31-422-037-0000 21-31-422-037-0000 26-05-310-018-0000 26-05-108-012-0000 26-05-101-0038-0000 26-05-102-018-0000 26-05-102-018-0000 26-05-102-038-0000 26-05-102-038-0000 26-05-103-007-0000 26-05-103-007-0000 26-05-103-007-0000 26-05-103-007-0000 26-05-103-007-0000 26-05-103-007-0000 26-05-103-007-0000 26-05-103-007-0000 26-06-219-010-0000 26-06-219-010-0000 | 9812 S EWING AVE 9370 S BRANDON AVE 13609 S EXCHANGE AVE 3320 E 88TH ST 2814 E 87TH ST 13435 S BRANDON AVE 9547 S EWING AVE 9027 S BURLEY AVE 9025 S MACKINAW AVE 3304 E 88TH ST 8840 S BURLEY AVE 8800 S BUFFALO AVE 8830 S BUFFALO AVE 8838 S BUFFALO AVE 8838 S BUFFALO AVE 8841 S BUFFALO AVE 8851 S BUFFALO AVE | Owned by City | POS-2 RS-2 RS-2 RS-2 B3-2 RT-4 C1-2 RS-3 RS-2 RS-2 RT-4 RT-3.5 RT-3.5 RT-3.5 RT-3.5 RT-3.5 RT-3.5 | 10 SOUTH CHICAGO 10 EAST SIDE 10 SOUTH CHICAGO | Unverified Partially Verified Verified Partially Verified Unverified | 9/20/1969 - 11/30/1999 - - - |
| 26-08-102-028-0000 26-06-419-028-0000 26-03-30-602-029-0000 26-05-101-042-0000 21-31-422-037-0000 21-31-422-039-0000 26-05-310-018-0000 26-05-310-018-0000 26-05-101-038-0000 26-05-101-038-0000 26-05-102-038-0000 26-05-102-038-0000 26-05-102-038-0000 26-05-103-038-0000 26-05-103-038-0000 26-05-103-038-0000 26-05-103-038-0000 26-05-103-038-0000 26-05-103-038-0000 26-05-103-038-0000 26-05-103-038-0000 26-05-103-038-0000 26-05-103-038-0000 26-05-103-038-0000 26-05-103-038-0000 26-05-103-038-0000 26-05-103-038-0000 26-05-103-038-0000 26-05-103-038-0000 26-05-103-038-0000 | 9812 S EWING AVE 9370 S BRANDON AVE 12609 S EXCHANGE AVE 3320 E 88TH ST 2814 E 87TH ST 13435 S BRANDON AVE 9547 S EWING AVE 9027 S BURLEY AVE 9025 S MACKINAW AVE 3304 E 88TH ST 8845 S BURLEY AVE 8800 S BUFFALO AVE 8824 S BUFFALO AVE 8824 S BUFFALO AVE 8836 S BUFFALO AVE 8831 S BUFFALO AVE 8831 S BUFFALO AVE 8841 S BUFFALO AVE 8841 S BUFFALO AVE 8851 S BUFFALO AVE 8891 S BUFFALO AVE 8991 S BUFFALO AVE 8993 S BUTEY AVE 89930 S BURLEY AVE | Owned by City | POS-2 RS-2 RS-2 RS-2 B3-2 RT-4 C1-2 RS-3 RS-2 RT-4 RT-3.5 RT-3.5 RT-3.5 RT-3.5 RT-3.5 RT-3.5 RT-3.5 RT-3.5 RT-3.5 RT-3.5 | 10 SOUTH CHICAGO 10 FAST SIDE 10 SOUTH CHICAGO 10 FAST SIDE 10 SOUTH CHICAGO | Unverified Partially Verified Verified Partially Verified Unverified | 9/20/1969 - 11/30/1999 - - - |
| 26-08-102-028-0000 26-05-101-042-0000 26-05-101-042-0000 21-31-422-037-0000 21-31-422-039-0000 26-31-403-013-0000 26-05-310-018-0000 26-05-310-018-0000 26-05-101-008-0000 26-05-102-013-0000 26-05-102-013-0000 26-05-102-013-0000 26-05-102-013-0000 26-05-103-017-0000 26-05-103-017-0000 26-05-103-017-0000 26-05-103-017-0000 26-05-103-017-0000 26-05-103-017-0000 26-05-103-017-0000 26-05-103-017-0000 26-05-103-017-0000 26-05-103-017-0000 26-05-103-017-0000 26-05-103-017-0000 26-05-113-017-0000 26-05-113-017-0000 | 9812 S EWING AVE 9370 S BRANDON AVE 12609 S EXCHANGE AVE 3320 E 88TH ST 2814 E 87TH ST 12814 E 87TH ST 13435 S BRANDON AVE 9547 S EWING AVE 9027 S BURLEY AVE 9027 S BURLEY AVE 8002 S MACKINAW AVE 3304 E 88TH ST 8845 S BURLEY AVE 8800 S BUFFALO AVE 8838 S BUFFALO AVE 8838 S BUFFALO AVE 8838 S BUFFALO AVE 88415 S BUFFALO AVE 8855 S BUFFALO AVE 8901 S BUFFALO AVE 8901 S BUFFALO AVE 8935 S BALTIMORE AVE 8935 S BALTIMORE AVE 8936 S BALTIMORE AVE | Owned by City | POS-2 RS-2 RS-2 RS-2 B3-2 RT-4 C1-2 RS-3 RS-2 RS-2 RT-4 RT-3.5 RT-3.5 RT-3.5 RT-3.5 RT-3.5 RT-3.5 RT-3.5 RT-3.5 RT-3.5 RT-3.5 RT-3.5 RT-3.5 RT-3.5 RT-3.5 RT-3.5 RT-3.5 RT-3.5 RT-3.5 RT-3.5 RT-3.5 RT-3.5 RT-3.5 RT-3.5 RT-3.5 RT-3.5 RT-3.5 RT-3.5 RT-3.5 RT-3.5 RT-3.5 RT-3.5 RT-3.5 RT-3.5 RT-3.5 RT-3.5 RT-3.5 RT-3.5 RT-3.5 RT-3.5 RT-3.5 RT-3.5 RT-3.5 RT-3.5 RT-3.5 RT-3.5 RT-3.5 RT-3.5 RT-3.5 RT-3.5 RT-3.5 RT-3.5 RT-3.5 RT-3.5 RT-3.5 RT-3.5 RT-3.5 RT-3.5 RT-3.5 RT-3.5 RT-3.5 RT-3.5 RT-3.5 RT-3.5 RT-3.5 RT-3.5 RT-3.5 RT-3.5 RT-3.5 RT-3.5 RT-3.5 RT-3.5 RT-3.5 RT-3.5 RT-3.5 RT-3.5 RT-3.5 RT-3.5 RT-3.5 RT-3.5 RT-3.5 RT-3.5 RT-3.5 RT-3.5 RT-3.5 RT-3.5 RT-3.5 RT-3.5 RT-3.5 RT-3.5 RT-3.5 RT-3.5 RT-3.5 RT-3.5 RT-3.5 RT-3.5 RT-3.5 RT-3.5 RT-3.5 RT-3.5 RT-3.5 RT-3.5 RT-3.5 RT-3.5 RT-3.5 RT-3.5 RT-3.5 RT-3.5 RT-3.5 RT-3.5 RT-3.5 RT-3.5 RT-3.5 RT-3.5 RT-3.5 RT-3.5 RT-3.5 RT-3.5 RT-3.5 RT-3.5 RT-3.5 RT-3.5 RT-3.5 RT-3.5 RT-3.5 RT-3.5 RT-3.5 RT-3.5 RT-3.5 RT-3.5 RT-3.5 RT-3.5 RT-3.5 RT-3.5 RT-3.5 RT-3.5 RT-3.5 RT-3.5 RT-3.5 RT-3.5 RT-3.5 RT-3.5 RT-3.5 RT-3.5 RT-3.5 RT-3.5 RT-3.5 RT-3.5 RT-3.5 RT-3.5 RT-3.5 RT-3.5 RT-3.5 RT-3.5 RT-3.5 RT-3.5 RT-3.5 RT-3.5 RT-3.5 RT-3.5 RT-3.5 RT-3.5 RT-3.5 RT-3.5 RT-3.5 RT-3.5 RT-3.5 RT-3.5 RT-3.5 RT-3.5 RT-3.5 RT-3.5 RT-3.5 RT-3.5 RT-3.5 RT-3.5 RT-3.5 RT-3.5 RT-3.5 RT-3.5 RT-3.5 RT-3.5 RT-3.5 RT-3.5 RT-3.5 RT-3.5 RT-3.5 RT-3.5 RT-3.5 RT-3.5 RT-3.5 RT-3.5 RT-3.5 RT-3.5 RT-3.5 RT-3.5 RT-3.5 RT-3.5 RT-3.5 RT-3.5 RT-3.5 RT-3.5 RT-3.5 RT-3.5 RT-3.5 RT-3.5 RT-3.5 RT-3.5 RT-3.5 RT-3.5 RT-3.5 RT-3.5 RT-3.5 RT-3.5 RT-3.5 RT-3.5 RT-3.5 RT-3.5 RT-3.5 RT-3.5 RT-3.5 RT-3.5 RT-3.5 RT-3.5 RT-3.5 RT-3.5 RT-3.5 RT-3.5 RT-3.5 RT-3.5 RT-3.5 RT-3.5 RT-3.5 RT-3.5 RT-3.5 RT-3.5 RT-3.5 RT-3.5 RT-3.5 RT-3.5 RT-3.5 RT-3.5 RT-3.5 RT-3.5 RT-3.5 RT-3.5 RT-3.5 RT-3.5 RT-3.5 RT-3.5 RT-3.5 RT-3.5 RT-3.5 RT-3.5 RT-3.5 RT-3.5 RT-3.5 RT-3.5 RT-3.5 RT-3.5 RT-3.5 RT-3.5 RT-3.5 RT-3.5 RT-3.5 RT-3.5 RT-3.5 RT-3.5 RT-3.5 RT-3.5 RT-3.5 RT-3.5 RT-3.5 RT-3.5 RT-3.5 RT-3.5 RT-3.5 RT-3.5 RT-3.5 RT-3.5 RT-3.5 RT-3.5 RT-3.5 RT-3.5 RT-3.5 RT | 10 SOUTH CHICAGO 10 EAST SIDE 10 SOUTH CHICAGO | Unverified Partially Verified Verified Partially Verified Unverified | 9/20/1969 - 11/30/1999 - - - |
| 26-08-102-028-0000 26-06-419-028-0000 26-03-30-602-029-0000 26-05-101-042-0000 21-31-422-037-0000 21-31-422-039-0000 26-05-310-018-0000 26-05-310-018-0000 26-05-101-038-0000 26-05-101-038-0000 26-05-102-038-0000 26-05-102-038-0000 26-05-102-038-0000 26-05-103-038-0000 26-05-103-038-0000 26-05-103-038-0000 26-05-103-038-0000 26-05-103-038-0000 26-05-103-038-0000 26-05-103-038-0000 26-05-103-038-0000 26-05-103-038-0000 26-05-103-038-0000 26-05-103-038-0000 26-05-103-038-0000 26-05-103-038-0000 26-05-103-038-0000 26-05-103-038-0000 26-05-103-038-0000 26-05-103-038-0000 | 9812 S EWING AVE 9370 S BRANDON AVE 12609 S EXCHANGE AVE 3320 E 88TH ST 2814 E 87TH ST 13435 S BRANDON AVE 9547 S EWING AVE 9027 S BURLEY AVE 9025 S MACKINAW AVE 3304 E 88TH ST 8845 S BURLEY AVE 8800 S BUFFALO AVE 8824 S BUFFALO AVE 8824 S BUFFALO AVE 8836 S BUFFALO AVE 8831 S BUFFALO AVE 8831 S BUFFALO AVE 8841 S BUFFALO AVE 8841 S BUFFALO AVE 8851 S BUFFALO AVE 8891 S BUFFALO AVE 8991 S BUFFALO AVE 8993 S BUTEY AVE 89930 S BURLEY AVE | Owned by City | POS-2 RS-2 RS-2 RS-2 B3-2 RT-4 C1-2 RS-3 RS-2 RS-2 RT-4 RT-3.5 RT-3.5 RT-3.5 RT-3.5 RT-3.5 RT-3.5 RT-3.5 RT-4 RT-4 RT-4 RT-4 RT-4 RT-4 RT-4 RT-4 | 10 SOUTH CHICAGO 10 EAST SIDE 10 SOUTH CHICAGO | Unverified Partially Verified Verified Partially Verified Unverified | 9/20/1969 - 11/30/1999 - - - |
| 26-08-102-028-0000 26-06-419-028-0000 26-03-30-60-029-0000 26-05-101-042-0000 21-31-422-037-0000 21-31-422-039-0000 26-05-310-018-0000 26-05-310-018-0000 26-05-101-038-0000 26-05-101-038-0000 26-05-102-038-0000 26-05-102-038-0000 26-05-102-038-0000 26-05-103-038-0000 26-05-103-038-0000 26-05-103-038-0000 26-05-103-038-0000 26-05-103-038-0000 26-05-103-038-0000 26-05-103-038-0000 26-05-103-038-0000 26-05-103-038-0000 26-05-103-038-0000 26-05-113-028-0000 26-05-113-028-0000 26-05-113-028-0000 26-05-113-028-0000 26-05-113-028-0000 26-05-113-028-0000 26-05-113-028-0000 26-05-113-028-0000 26-05-113-028-0000 26-05-113-028-0000 26-05-113-028-0000 | 9812 S EWING AVE 9370 S BRANDON AVE 12609 S EXCHANGE AVE 3320 E 88TH ST 2814 E 87TH ST 13435 S BRANDON AVE 9547 S EWING AVE 9027 S BURLEY AVE 9025 S MACKINAW AVE 3304 E 88TH ST 8845 S BURLEY AVE 8800 S BUFFALO AVE 8824 S BUFFALO AVE 8824 S BUFFALO AVE 8825 S BUFFALO AVE 8836 S BUFFALO AVE 8836 S BUFFALO AVE 8813 F S BUFFALO AVE 8813 F S BUFFALO AVE 8931 S BURLEY AVE 9113 S MACKINAW AVE 9132 S MACKINAW AVE 9132 S MACKINAW AVE 9132 S MACKINAW AVE 9132 S MACKINAW AVE 8901 S BUTHON ST | Owned by City | POS-2 RS-2 RS-2 RS-2 B3-2 RT-4 C1-2 RS-3 RS-2 RT-4 RT-3.5 RT-3.5 RT-3.5 RT-3.5 RT-3.5 RT-3.5 RT-3.5 RT-3.5 RT-4 RT-4 RT-4 RT-4 RT-4 RT-4 RT-4 RT-4 | 10 SOUTH CHICAGO 10 FAST SIDE 10 SOUTH CHICAGO | Unverified Partially Verified Verified Partially Verified Unverified | 9/20/1969 - 11/30/1999 - - - |
| 26-08-102-028-0000 26-06-419-028-0000 26-03-306-029-0000 26-05-101-042-0000 21-31-422-037-0000 21-31-422-037-0000 26-05-310-018-0000 26-05-310-018-0000 26-05-110-008-0000 26-05-102-018-0000 26-05-102-018-0000 26-05-102-038-0000 26-05-102-038-0000 26-05-102-038-0000 26-05-103-007-0000 26-05-103-007-0000 26-05-103-007-0000 26-05-103-007-0000 26-05-103-007-0000 26-05-103-007-0000 26-05-103-007-0000 26-05-103-007-0000 26-05-103-007-0000 26-05-103-007-0000 26-05-113-002-0000 26-05-113-002-0000 26-05-113-002-0000 26-05-113-002-0000 26-05-113-002-0000 26-05-113-002-0000 | 9812 S EWING AVE 9370 S BRANDON AVE 12609 S EXCHANGE AVE 3320 E 88TH ST 2814 E 87TH ST 13435 S BRANDON AVE 9547 S EWING AVE 9027 S BURLEY AVE 9025 S MACKINAW AVE 3304 E 88TH ST 8840 S BURLEY AVE 8800 S BUFFALO AVE 8840 S BUFFALO AVE 8841 S BUFFALO AVE 8855 S BUFFALO AVE 8901 S BUFFALO AVE 8901 S BUFFALO AVE 8911 S BUFFALO AVE 8935 S BUFFALO AVE | Owned by City | POS-2 RS-2 RS-2 RS-2 B3-2 RT-4 C1-2 RS-3 RS-2 RS-2 RT-4 RT-3.5 RT-3.5 RT-3.5 RT-3.5 RT-3.5 RT-3.5 RT-3.5 RT-4 RT-4 RT-4 RT-4 RT-4 RT-4 RT-4 RT-4 | 10 SOUTH CHICAGO 10 EAST SIDE 10 SOUTH CHICAGO | Unverified Partially Verified Verified Partially Verified Unverified | 9/20/1969 - 11/30/1999 - - - |
| 26-08-102-028-0000 26-05-101-042-0000 26-05-101-042-0000 21-31-422-037-0000 21-31-422-037-0000 21-31-422-039-0000 26-05-310-018-0000 26-05-310-018-0000 26-05-101-008-0000 26-05-101-008-0000 26-05-102-018-0000 26-05-102-018-0000 26-05-102-018-0000 26-05-102-018-0000 26-05-103-019-0000 26-05-103-019-0000 26-05-103-019-0000 26-05-103-019-0000 26-05-103-019-0000 26-05-113-022-0000 26-05-113-023-0000 26-05-113-028-0000 26-05-113-028-0000 26-05-113-028-0000 26-05-113-028-0000 26-05-113-028-0000 26-05-113-028-0000 26-05-113-028-0000 26-05-113-028-0000 26-05-113-028-0000 26-05-113-028-0000 26-05-113-028-0000 26-05-113-028-0000 | 9812 S EWING AVE 9370 S BRANDON AVE 12609 S EXCHANGE AVE 3320 E 88TH ST 2814 E 87TH ST 12814 E 87TH ST 13435 S BRANDON AVE 9547 S EWING AVE 9027 S BURLEY AVE 9025 S MACKINAW AVE 3304 E 88TH ST 8845 S BURLEY AVE 8800 S BUFFALO AVE 8838 S BUFFALO AVE 8838 S BUFFALO AVE 8838 S BUFFALO AVE 8935 S BALTIMORE AVE 8935 S BALTIMORE AVE 9330 S BURLEY AVE 9330 S BURLEY AVE | Owned by City | POS-2 RS-2 RS-2 RS-2 B3-2 RT-4 C1-2 RS-3 RS-2 RT-4 RT-3.5 RT-3.5 RT-3.5 RT-3.5 RT-3.5 RT-3.5 RT-3.5 RT-4 RT-4 RT-4 | 10 SOUTH CHICAGO 10 EAST SIDE 10 SOUTH CHICAGO | Unverified Partially Verified Verified Partially Verified Unverified | 9/20/1969 - 11/30/1999 - - - |
| 26-08-102-028-0000 26-06-419-028-0000 26-03-30-6029-0000 26-05-101-042-0000 21-31-422-037-0000 21-31-422-037-0000 21-31-422-037-0000 26-05-310-018-0000 26-05-310-018-0000 26-05-110-008-0000 26-05-102-018-0000 26-05-102-018-0000 26-05-102-038-0000 26-05-102-038-0000 26-05-103-007-0000 26-05-103-007-0000 26-05-103-007-0000 26-05-103-007-0000 26-05-103-007-0000 26-05-103-007-0000 26-05-103-007-0000 26-05-113-007-0000 26-06-219-010-0000 26-06-219-010-0000 26-06-219-010-0000 26-06-218-013-0000 26-06-218-026-0000 26-06-218-026-0000 26-06-218-026-0000 26-06-218-026-0000 26-06-218-026-0000 26-06-218-026-0000 26-06-218-026-0000 | 9812 S EWING AVE 9370 S BRANDON AVE 12609 S EXCHANGE AVE 3320 E 88TH ST 2814 E 87TH ST 13435 S BRANDON AVE 9547 S EWING AVE 9027 S BURLEY AVE 9025 S MACKINAW AVE 3304 E 88TH ST 8840 S BURLEY AVE 8800 S BUFFALO AVE 8840 S BUFFALO AVE 8841 S BUFFALO AVE 8911 S BUFFALO AVE 8911 S BUFFALO AVE 8911 S BUFFALO AVE 8918 S BUFFALO AVE 8915 S BUFFALO AVE 8915 S BUFFALO AVE 8935 S BUFFALO AVE 8915 S BUFFALO AVE 8936 S BURLEY AVE 9118 S MACKINAW AVE 9118 S MACKINAW AVE 912 S BALTIMORE AVE 8910 S BALTIMORE AVE 8912 S BALTIMORE AVE | Owned by City | POS-2 RS-2 RS-2 RS-2 RS-2 RS-2 RT-4 C1-2 RS-3 RS-2 RT-4 RT-3.5 RT-3.5 RT-3.5 RT-3.5 RT-3.5 RT-3.5 RT-3.5 RT-4 RT-4 RT-4 RT-4 RT-4 RT-4 RT-4 RT-4 | 10 SOUTH CHICAGO 10 EAST SIDE 10 SOUTH CHICAGO | Unverified Partially Verified Verified Partially Verified Unverified | 9/20/1969 - 11/30/1999 - - - |
| 26-08-102-028-0000 26-06-419-028-0000 26-03-30-60-029-0000 26-05-101-042-0000 21-31-422-037-0000 21-31-422-039-0000 26-05-310-018-0000 26-05-310-018-0000 26-05-310-018-0000 26-05-101-038-0000 26-05-101-038-0000 26-05-102-038-0000 26-05-102-038-0000 26-05-102-038-0000 26-05-103-038-0000 26-05-103-038-0000 26-05-103-038-0000 26-05-103-038-0000 26-05-103-038-0000 26-05-103-038-0000 26-05-103-038-0000 26-05-103-038-0000 26-05-103-038-0000 26-05-113-028-0000 26-05-113-028-0000 26-05-113-028-0000 26-06-218-025-0000 26-06-218-025-0000 26-06-218-025-0000 26-06-218-025-0000 26-06-218-025-0000 26-06-218-025-0000 26-06-218-025-0000 26-06-218-025-0000 26-06-218-025-0000 26-06-218-025-0000 26-06-218-025-0000 26-06-218-025-0000 26-06-218-025-0000 26-06-218-025-0000 26-06-218-025-0000 26-06-218-025-0000 | 9812 S EWING AVE 9370 S BRANDON AVE 12609 S EXCHANGE AVE 3320 E 88TH ST 2814 E 87TH ST 13435 S BRANDON AVE 9547 S EWING AVE 9027 S BURLEY AVE 9025 S MACKINAW AVE 3304 E 88TH ST 8845 S BURLEY AVE 8800 S BUFFALO AVE 8845 S BURLEY AVE 8801 S BUFFALO AVE 8845 S BURLEY AVE 9034 S BUFFALO AVE 8841 S BUFFALO AVE 8841 S BUFFALO AVE 8841 S BUFFALO AVE 8841 S BUFFALO AVE 8931 S BUFFALO AVE 8913 S BUFFALO AVE 8930 S BURLEY AVE 9118 S MACKINAW AVE 9132 S MACKINAW AVE 9132 S MACKINAW AVE 9132 S BALTIMORE AVE 8912 S BALTIMORE AVE 8912 S BALTIMORE AVE 8912 S BALTIMORE AVE | Owned by City | POS-2 RS-2 RS-2 RS-2 RS-2 RS-2 RS-2 RT-4 C1-2 RS-3 RS-2 RT-4 RT-3.5 RT-3.5 RT-3.5 RT-3.5 RT-3.5 RT-3.5 RT-4 RT-4 RT-4 RT-4 RT-4 RT-4 RT-4 RT-4 | 10 SOUTH CHICAGO 10 EAST SIDE 10 SOUTH CHICAGO 10 SOUTH C | Unverified Partially Verified Verified Partially Verified Unverified | 9/20/1969 - 11/30/1999 - - - |
| 26-08-102-028-0000 26-06-419-028-0000 26-03-306-029-0000 26-05-101-042-0000 21-31-422-039-0000 26-31-403-013-0000 26-05-310-018-0000 26-05-310-018-0000 26-05-310-018-0000 26-05-101-038-0000 26-05-101-038-0000 26-05-102-038-0000 26-05-102-038-0000 26-05-102-038-0000 26-05-103-038-0000 26-05-103-038-0000 26-05-103-038-0000 26-05-103-038-0000 26-05-103-038-0000 26-05-103-038-0000 26-05-103-038-0000 26-05-103-038-0000 26-05-103-038-0000 26-05-103-038-0000 26-05-103-038-0000 26-05-113-028-0000 26-06-218-028-0000 26-06-218-028-0000 26-06-218-028-0000 26-06-218-038-0000 26-06-218-038-0000 26-06-218-038-0000 26-06-218-038-0000 26-06-218-038-00000 26-06-218-038-00000 26-06-218-038-00000 26-06-218-038-00000 26-06-218-038-00000 26-06-218-038-00000 26-31-204-033-00000 26-31-204-033-00000 26-31-204-033-00000 21-33-2204-045-00000 | 9812 S EWING AVE 9370 S BRANDON AVE 12609 S EXCHANGE AVE 3320 E 88TH ST 2814 E 87TH ST 13435 S BRANDON AVE 9547 S EWING AVE 9027 S BURLEY AVE 9025 S MACKINAW AVE 3304 E 88TH ST 8845 S BURLEY AVE 8800 S BUFFALO AVE 8845 S BURLEY AVE 8801 S BUFFALO AVE 8845 S BURLEY AVE 9034 S BUFFALO AVE 8841 S BUFFALO AVE 8841 S BUFFALO AVE 8841 S BUFFALO AVE 8913 S BURLEY AVE 9118 S MACKINAW AVE 9132 S MACKINAW AVE 9132 S MACKINAW AVE 9132 S BALTIMORE AVE 8912 S BALTIMORE AVE 8912 S BALTIMORE AVE 10556 S AVENUE L 2956 E 127TH ST 3312 E 1315T ST 3312 E 1315T ST 3315 SURLEY AVE | Owned by City | POS-2 RS-2 RS-2 RS-2 RS-2 RS-2 RT-4 C1-2 RS-2 RS-2 RT-4 RT-3.5 RT-3.5 RT-3.5 RT-3.5 RT-3.5 RT-3.5 RT-4 RT-4 RT-4 RM-5 RT-4 RT-4 RT-4 RT-4 RT-4 RT-4 RT-4 RT-4 | 10 SOUTH CHICAGO 10 EAST SIDE 10 SOUTH CHICAGO 10 SOUTH C | Unverified Partially Verified Verified Partially Verified Unverified | 9/20/1969 - 11/30/1999 - - - |
| 26-08-102-028-0000 26-05-101-042-0000 21-31-422-037-0000 21-31-422-037-0000 21-31-422-039-0000 26-05-310-018-0000 26-05-310-018-0000 26-05-310-018-0000 26-05-101-008-0000 26-05-101-008-0000 26-05-102-018-0000 26-05-102-018-0000 26-05-102-038-0000 26-05-102-038-0000 26-05-102-038-0000 26-05-103-0000 26-05-103-0000 26-05-103-0000 26-05-103-0000 26-05-103-0000 26-05-103-0000 26-05-103-0000 26-05-103-0000 26-05-103-0000 26-05-103-0000 26-05-103-0000 26-05-113-023-0000 26-05-113-023-0000 26-05-113-023-0000 26-05-113-032-0000 26-05-113-032-0000 26-05-113-032-0000 26-05-113-032-0000 26-05-113-032-0000 26-05-113-032-0000 26-05-113-032-0000 26-05-113-032-0000 26-05-113-032-0000 26-05-113-032-0000 26-05-113-032-0000 26-05-113-032-0000 26-05-113-032-0000 26-05-13-04-033-0000 26-05-31-04-033-0000 26-05-31-04-033-0000 26-05-31-04-033-0000 26-05-31-04-033-0000 26-05-31-04-04-00000 21-31-2-04-045-00000 | 9812 S EWING AVE 9370 S BRANDON AVE 12609 S EXCHANGE AVE 3320 E 88TH ST 2814 E 87TH ST 12814 E 87TH ST 13435 S BRANDON AVE 9547 S EWING AVE 9027 S BURLEY AVE 9025 S MACKINAW AVE 3304 E 88TH ST 8845 S BURLEY AVE 8800 S BUFFALO AVE 8800 S BUFFALO AVE 8838 S BUFFALO AVE 8838 S BUFFALO AVE 8838 S BUFFALO AVE 8838 S BUFFALO AVE 8901 S BUFFALO AVE 8901 S BUFFALO AVE 8901 S BUFFALO AVE 8910 S BUFFALO AVE 8910 S BUFFALO AVE 8910 S BUFFALO AVE 8935 S BALTIMORE AVE 8930 S BALTIMORE AVE 9312 S BALTIMORE AVE 8912 S BALTIMORE AVE 8912 S BALTIMORE AVE 10556 S AVENUE L 10566 S AVENUE L 10566 S AVENUE L 10566 S MUSKEGON AVE 8454 S BUFFALO AVE | Owned by City | POS-2 RS-2 RS-2 RS-2 RS-2 RS-2 RT-4 C1-2 RS-2 RT-4 RT-3.5 RT-3.5 RT-3.5 RT-3.5 RT-3.5 RT-3.5 RT-4 RT-4 RT-4 RT-4 RM-5 RT-4 RT-4 RM-5 RT-4 RT-4 RT-4 RT-4 RT-4 RT-4 RT-4 RT-4 | 10 SOUTH CHICAGO 10 EAST SIDE 10 SOUTH CHICAGO 10 FAST SIDE 10 SOUTH CHICAGO | Unverified Partially Verified Verified Verified Unverified | 9/20/1969 - 11/30/1999 - - - |
| 26-08-102-028-0000 26-06-419-028-0000 26-03-30-6029-0000 26-05-101-042-0000 21-31-422-037-0000 21-31-422-037-0000 21-31-422-037-0000 26-05-310-018-0000 26-05-310-018-0000 26-05-110-008-0000 26-05-102-018-0000 26-05-102-018-0000 26-05-102-038-0000 26-05-102-038-0000 26-05-102-038-0000 26-05-103-007-0000 26-05-103-007-0000 26-05-103-007-0000 26-05-103-007-0000 26-05-103-007-0000 26-05-103-007-0000 26-05-113-032-0000 26-05-113-032-0000 26-06-218-018-0000 26-06-218-018-0000 26-06-218-018-0000 26-06-218-018-0000 26-06-218-018-0000 26-06-218-018-0000 26-06-218-018-0000 26-06-218-018-0000 26-06-218-018-0000 26-06-218-018-0000 26-06-218-018-0000 26-06-218-018-0000 26-06-218-018-0000 26-06-218-018-0000 26-06-218-018-0000 26-06-218-018-0000 26-06-413-018-00000 26-06-413-018-00000 26-06-413-018-00000 26-06-413-032-00000 | 9812 S EWING AVE 9370 S BRANDON AVE 12609 S EXCHANGE AVE 3320 E 88TH ST 2814 E 87TH ST 13435 S BRANDON AVE 9547 S EWING AVE 9027 S BURLEY AVE 9025 S MACKINAW AVE 3304 E 88TH ST 8840 S BURLEY AVE 8800 S BUFFALO AVE 8840 S BUFFALO AVE 8841 S BUFFALO AVE 8841 S BUFFALO AVE 8841 S BUFFALO AVE 8841 S BUFFALO AVE 8901 S BUFFALO AVE 8911 S BUFFALO AVE 8911 S BUFFALO AVE 8918 S BALTIMORE AVE 8930 S BURLEY AVE 9118 S MACKINAW AVE 9132 S MACKINAW AVE 9132 S BALTIMORE AVE 8912 S BALTIMORE AVE 10556 S AVENUE L 2956 E 127TH ST 3312 E 131ST ST 9356 S MUSKEGON AVE 8454 S BURLEY AVE 9220 S BURLEY AVE 9220 S BURLEY AVE | Owned by City | POS-2 RS-2 RS-2 RS-2 RS-2 RS-2 RS-2 RT-4 C1-2 RS-3 RS-2 RT-4 RT-3.5 RT-3.5 RT-3.5 RT-3.5 RT-3.5 RT-3.5 RT-4 RT-4 RT-4 RT-4 RT-4 RT-4 RT-4 RT-4 | 10 SOUTH CHICAGO 10 FAST SIDE 10 SOUTH CHICAGO | Unverified Partially Verified Verified Partially Verified Unverified | 9/20/1969 - 11/30/1999 - - - |
| 26-08-102-028-0000 26-06-149-028-0000 26-05-101-042-0000 21-31-422-037-0000 21-31-422-039-0000 26-31-0018-0000 26-31-0018-0000 26-31-0018-0000 26-05-310-018-0000 26-05-310-018-0000 26-05-101-008-0000 26-05-102-018-0000 26-05-102-018-0000 26-05-102-018-0000 26-05-102-018-0000 26-05-102-018-0000 26-05-103-0000 26-05-103-0000 26-05-103-0000 26-05-103-0000 26-05-103-0000 26-05-103-0000 26-05-103-0000 26-05-103-0000 26-05-103-0000 26-05-103-0000 26-05-103-0000 26-05-103-0000 26-05-103-0000 26-05-113-028-0000 26-05-113-028-0000 26-06-218-036-0000 26-06-218-036-0000 26-06-218-036-0000 26-06-311-036-0000 26-06-311-036-0000 26-06-311-036-0000 26-06-311-036-0000 26-06-311-036-0000 26-06-311-036-0000 26-06-413-030-00000 26-06-413-030-00000 26-06-413-030-00000 26-06-413-040-00000 | 9812 S EWING AVE 9370 S BRANDON AVE 12609 S EXCHANGE AVE 3320 E 88TH ST 2814 E 87TH ST 2814 E 87TH ST 13435 S BRANDON AVE 9547 S EWING AVE 9027 S BURLEY AVE 9025 S MACKINAW AVE 3304 E 88TH ST 8845 S BURLEY AVE 8800 S BUFFALO AVE 8830 S BUFFALO AVE 8838 S BUFFALO AVE 8838 S BUFFALO AVE 8838 S BUFFALO AVE 8838 S BUFFALO AVE 8835 S BUFFALO AVE 8835 S BUFFALO AVE 8855 S BUFFALO AVE 8855 S BUFFALO AVE 8913 S BUFFALO AVE 8914 S MACKINAW AVE 9122 S BALTIMORE AVE 9125 S ALTIMORE AVE 8912 S BALTIMORE AVE 8912 S BALTIMORE AVE 8912 S BURLEY AVE 9220 S BURLEY AVE 9220 S BURLEY AVE 9220 S BURLEY AVE | Owned by City | POS-2 RS-2 RS-2 RS-2 RS-2 RS-2 RS-2 RT-4 C1-2 RS-3 RS-2 RT-4 RT-3.5 RT-3.5 RT-3.5 RT-3.5 RT-3.5 RT-3.5 RT-4 RT-4 RT-4 RT-4 RT-4 RT-4 RT-4 RT-4 | 10 SOUTH CHICAGO 10 FAST SIDE 10 SOUTH CHICAGO | Unverified Partially Verified Verified Partially Verified Verified Unverified | 9/20/1969 - 11/30/1999 - - - |
| 26-08-102-028-0000 26-06-419-028-0000 26-03-306-029-0000 26-05-101-042-0000 21-31-422-037-0000 21-31-422-037-0000 21-31-422-039-0000 26-05-310-018-0000 26-05-310-018-0000 26-05-101-008-0000 26-05-101-008-0000 26-05-102-018-0000 26-05-102-018-0000 26-05-102-033-0000 26-05-102-033-0000 26-05-103-031-0000 26-05-103-0000 26-05-108-001-0000 26-05-108-001-0000 26-05-108-001-0000 26-05-108-001-0000 26-05-108-001-0000 26-05-108-001-0000 26-05-108-001-0000 26-05-113-023-0000 26-05-113-023-0000 26-06-218-026-0000 26-06-218-026-0000 26-06-218-026-0000 26-06-321-036-0000 26-06-321-036-0000 26-06-321-036-0000 26-06-321-036-0000 26-06-321-036-0000 26-06-31-030-0000 26-06-31-030-0000 26-06-31-030-0000 26-06-31-030-0000 26-06-413-030-0000 26-06-413-030-0000 26-06-413-030-0000 26-06-413-030-00000 26-06-413-030-00000 26-06-413-030-0000000 26-06-413-040-00000 | 9812 S EWING AVE 9370 S BRANDON AVE 12609 S EXCHANGE AVE 3320 E 88TH ST 2814 E 87TH ST 12814 E 87TH ST 13435 S BRANDON AVE 9547 S EWING AVE 9027 S BURLEY AVE 9025 S MACKINAW AVE 3304 E 88TH ST 8845 S BURLEY AVE 8800 S BUFFALO AVE 8800 S BUFFALO AVE 8838 S BUFFALO AVE 8838 S BUFFALO AVE 8838 S BUFFALO AVE 8838 S BUFFALO AVE 8931 S BUFFALO AVE 8901 S BUFFALO AVE 8901 S BUFFALO AVE 8911 S BUFFALO AVE 8911 S BUFFALO AVE 8931 S BUFFALO AVE 8932 S BUFFALO AVE 8330 S BURLEY AVE 3302 E 92ND ST 8910 S BALTIMORE AVE 10556 S AVENUE L 2956 E 127TH ST 3312 E 131ST ST 3365 S MUSKEGON AVE 8454 S BURLEY AVE 220 S BURLEY AVE 2206 E 93RD ST 2224 S BURLEY AVE | Owned by City | POS-2 RS-2 RS-2 RS-2 RS-2 RS-2 RS-3 RS-2 RT-4 RS-3 RS-2 RT-4 RT-3.5 RT-3 | 10 SOUTH CHICAGO 10 EAST SIDE 10 SOUTH CHICAGO | Unverified Partially Verified Verified Verified Inverified Unverified | 9/20/1969 - 11/30/1999 - - - |
| 26-08-102-028-0000 26-06-149-028-0000 26-05-101-042-0000 21-31-422-037-0000 21-31-422-039-0000 26-31-0018-0000 26-31-0018-0000 26-31-0018-0000 26-05-310-018-0000 26-05-310-018-0000 26-05-101-008-0000 26-05-102-018-0000 26-05-102-018-0000 26-05-102-018-0000 26-05-102-018-0000 26-05-102-018-0000 26-05-103-0000 26-05-103-0000 26-05-103-0000 26-05-103-0000 26-05-103-0000 26-05-103-0000 26-05-103-0000 26-05-103-0000 26-05-103-0000 26-05-103-0000 26-05-103-0000 26-05-103-0000 26-05-103-0000 26-05-113-028-0000 26-05-113-028-0000 26-06-218-036-0000 26-06-218-036-0000 26-06-218-036-0000 26-06-311-036-0000 26-06-311-036-0000 26-06-311-036-0000 26-06-311-036-0000 26-06-311-036-0000 26-06-311-036-0000 26-06-413-030-00000 26-06-413-030-00000 26-06-413-030-00000 26-06-413-040-00000 | 9812 S EWING AVE 9370 S BRANDON AVE 12609 S EXCHANGE AVE 3320 E 88TH ST 2814 E 87TH ST 13435 S BRANDON AVE 9547 S EWING AVE 9027 S BURLEY AVE 9025 S MACKINAW AVE 3304 E 88TH ST 8840 S BURLEY AVE 8800 S BUFFALO AVE 8840 S BUFFALO AVE 8841 S BUFFALO AVE 8842 S BUFFALO AVE 8841 S BUFFALO AVE 8841 S BUFFALO AVE 8911 S BUFFALO AVE 8915 S BUTFALO AVE 8915 S BUTFALO AVE 8915 S BUTFALO AVE 8915 S BUTFALO AVE 8915 S BALTIMORE AVE 8936 S BURLEY AVE 9118 S MACKINAW AVE 9132 S MACKINAW AVE 9132 S BALTIMORE AVE 8912 S BALTIMORE AVE 10556 S AVENUE L 2956 E 127TH ST 3312 E 131ST ST 9356 S MUSKEGON AVE 8454 S BURLEY AVE 9206 E 93RD ST 9224 S BURLEY AVE 10120 S COMMERCIAL AVE | Owned by City | POS-2 RS-2 RS-2 RS-2 RS-2 RS-2 RS-2 RT-4 C1-2 RS-3 RS-2 RT-4 RT-3.5 RT-3.5 RT-3.5 RT-3.5 RT-3.5 RT-3.5 RT-4 RT-4 RT-4 RT-4 RT-4 RT-4 RT-4 RT-4 | 10 SOUTH CHICAGO 10 FAST SIDE 10 SOUTH CHICAGO | Unverified Partially Verified Verified Partially Verified Verified Unverified | 9/20/1969 - 11/30/1999 - - - |
| 26-08-102-028-0000 26-06-419-028-0000 26-03-30-60-029-0000 26-31-30-60-029-0000 21-31-422-037-0000 21-31-422-037-0000 21-31-422-039-0000 26-03-101-018-0000 26-05-310-018-0000 26-05-110-008-0000 26-05-102-018-0000 26-05-102-018-0000 26-05-102-038-0000 26-05-102-038-0000 26-05-102-038-0000 26-05-103-007-0000 26-05-103-007-0000 26-05-103-007-0000 26-05-103-007-0000 26-05-103-007-0000 26-05-103-007-0000 26-05-113-007-0000 26-06-219-010-0000 26-06-219-010-0000 26-06-218-026-0000 26-06-218-026-0000 26-06-218-026-0000 26-06-218-026-0000 26-06-218-026-0000 26-06-218-026-0000 26-06-218-026-0000 26-06-218-026-0000 26-06-218-026-0000 26-06-218-026-0000 26-06-218-026-0000 26-06-413-030-0000 26-06-413-030-0000 26-06-413-030-0000 26-06-413-030-0000 26-06-413-030-0000 26-06-413-030-0000 26-06-413-040-0000 26-06-413-040-0000 26-06-413-040-0000 26-06-413-040-0000 | 9812 S EWING AVE 9370 S BRANDON AVE 12609 S EXCHANGE AVE 3320 E 88TH ST 2814 E 87TH ST 12814 E 87TH ST 13435 S BRANDON AVE 9547 S EWING AVE 9027 S BURLEY AVE 9025 S MACKINAW AVE 3304 E 88TH ST 8845 S BURLEY AVE 8800 S BUFFALO AVE 8800 S BUFFALO AVE 8838 S BUFFALO AVE 8838 S BUFFALO AVE 8838 S BUFFALO AVE 8838 S BUFFALO AVE 8931 S BUFFALO AVE 8901 S BUFFALO AVE 8901 S BUFFALO AVE 8911 S BUFFALO AVE 8911 S BUFFALO AVE 8931 S BUFFALO AVE 8932 S BUFFALO AVE 8330 S BURLEY AVE 3302 E 92ND ST 8910 S BALTIMORE AVE 10556 S AVENUE L 2956 E 127TH ST 3312 E 131ST ST 3365 S MUSKEGON AVE 8454 S BURLEY AVE 220 S BURLEY AVE 2206 E 93RD ST 2224 S BURLEY AVE | Owned by City | POS-2 RS-2 RS-2 RS-2 RS-2 RS-2 RS-2 RT-4 C1-2 RS-3 RS-2 RT-4 RT-3.5 RT-3.5 RT-3.5 RT-3.5 RT-3.5 RT-3.5 RT-4 RT-4 RT-4 RT-4 RT-4 RT-4 RT-4 RT-4 | 10 SOUTH CHICAGO 10 EAST SIDE 10 SOUTH CHICAGO | Unverified Partially Verified Verified Partially Verified Verified Unverified | 9/20/1969 - 11/30/1999 |
| 26-08-102-028-0000 26-05-101-042-0000 21-31-422-037-0000 21-31-422-039-0000 26-05-101-042-0000 21-31-422-039-0000 26-31-403-013-0000 26-05-310-018-0000 26-05-310-018-0000 26-05-101-008-0000 26-05-102-018-0000 26-05-102-018-0000 26-05-102-018-0000 26-05-102-018-0000 26-05-102-018-0000 26-05-103-0000 26-05-103-0000 26-05-103-0000 26-05-103-0000 26-05-113-022-0000 26-05-113-023-0000 26-05-113-023-0000 26-05-113-023-0000 26-05-113-023-0000 26-05-113-028-0000 26-05-113-028-0000 26-05-113-028-0000 26-05-113-028-0000 26-05-113-028-0000 26-06-218-038-0000 26-06-218-038-0000 26-06-311-038-0000 26-06-311-038-0000 26-06-413-038-0000 26-06-413-038-0000 26-06-413-038-0000 26-06-413-038-0000 26-06-413-040-0000 26-06-413-040-0000 26-06-413-040-0000 26-06-413-040-0000 26-06-112-042-00000 26-06-112-042-00000 26-06-113-042-00000 26-07-164-007-00000 26-08-102-042-00000 | 9812 S EWING AVE 9370 S BRANDON AVE 12609 S EXCHANGE AVE 3320 E 88TH ST 2814 E 87TH ST 2814 E 87TH ST 13435 S BRANDON AVE 9547 S EWING AVE 9027 S BURLEY AVE 9025 S MACKINAW AVE 3304 E 88TH ST 8845 S BURLEY AVE 8800 S BUFFALO AVE 8830 S BUFFALO AVE 8838 S BUFFALO AVE 8838 S BUFFALO AVE 8838 S BUFFALO AVE 8835 S BUFFALO AVE 8901 S BUFFALO AVE 8901 S BUFFALO AVE 8911 S BUFFALO AVE 8925 S BALTIMORE AVE 8930 S BURLEY AVE 9118 S MACKINAW AVE 9125 S MACKINAW AVE 9125 S BALTIMORE AVE 8912 S BURLEY AVE 9220 S BURLEY AVE 9220 S BURLEY AVE 9220 S BURLEY AVE | Owned by City | POS-2 RS-2 RS-2 RS-2 RS-2 RS-2 RS-3 RS-2 RT-4 C1-2 RS-3 RS-2 RT-4 RT-3.5 RT-3.5 RT-3.5 RT-3.5 RT-3.5 RT-3.5 RT-3.5 RT-4 RS-2 RT-4 RT-4 POS-2 RS-3 RS-2 RS-4 RT-4 RT-4 POS-2 RS-3 RS-2 RS-2 RS-2 RS-2 RS-2 RS-2 RS-2 RS-2 | 10 SOUTH CHICAGO 10 FAST SIDE 10 SOUTH CHICAGO | Unverified Partially Verified Verified Partially Verified Verified Unverified | 9/20/1969 - 11/30/1999 |
| 26-08-102-028-0000 26-06-419-028-0000 26-03-306-029-0000 26-05-101-042-0000 21-31-422-037-0000 21-31-422-037-0000 21-31-422-039-0000 26-05-310-018-0000 26-05-310-018-0000 26-05-101-008-0000 26-05-101-008-0000 26-05-102-038-0000 26-05-102-038-0000 26-05-102-038-0000 26-05-102-038-0000 26-05-102-038-0000 26-05-103-0000 26-05-108-001-00000 26-05-108-001-00000 26-05-108-001-00000 26-05-108-001-00000 26-05-108-001-00000 26-05-108-001-00000 26-05-108-001-00000 26-06-218-028-00000 26-06-218-028-00000 26-06-218-028-00000 26-06-311-0328-00000 26-06-311-0328-00000 26-06-311-038-00000 26-06-311-038-00000 26-06-311-038-00000 26-06-311-038-00000 26-06-311-038-00000 26-06-311-038-00000 26-06-311-038-00000 26-06-413-038-00000 26-06-413-038-00000 26-06-413-038-00000 26-06-413-038-00000 26-06-413-038-00000 26-06-413-038-00000 26-06-413-038-00000 26-06-413-040-00000 26-07-164-007-00000 26-08-110-008-00000 | 9812 S EWING AVE 9370 S BRANDON AVE 12609 S EXCHANGE AVE 3320 E 88TH ST 2814 E 87TH ST 12814 E 87TH ST 13435 S BRANDON AVE 9547 S EWING AVE 9027 S BURLEY AVE 9025 S MACKINAW AVE 3304 E 88TH ST 8840 S BURLEY AVE 8800 S BUFFALO AVE 8800 S BUFFALO AVE 8815 S BUFFALO AVE 8836 S BUFFALO AVE 8835 S BUFFALO AVE 8835 S BUFFALO AVE 8835 S BUFFALO AVE 8931 S BUFFALO AVE 8901 S BUFFALO AVE 8901 S BUFFALO AVE 8901 S BUFFALO AVE 8911 S BUFFALO AVE 8910 S BUFFALO AVE 8911 S BUFFALO AVE 8910 S BUFFALO AVE 8910 S BUFFALO AVE 8911 S MACKINAW AVE 1312 F 1315T ST 1312 F 1315T ST 1336 S AVUSKEGON AVE 8454 S BURLEY AVE 12020 S GOMMERCIAL AVE 9888 S EWINIG AVE | Owned by City | POS-2 RS-2 RS-2 RS-2 RS-2 RS-2 RS-3 RS-2 RT-4 RT-3.5 RS-3 RT-3.5 | 10 SOUTH CHICAGO 10 EAST SIDE 10 SOUTH CHICAGO 10 SOUTH C | Unverified Partially Verified Verified Partially Verified Unverified Verified Verified Verified Verified Verified Verified Verified Verified | 9/20/1969 - 11/30/1999 |
| 26-08-102-028-0000 26-06-419-028-0000 26-05-101-042-0000 21-31-422-037-0000 21-31-422-037-0000 21-31-422-039-0000 26-05-310-018-0000 26-05-310-018-0000 26-05-110-008-0000 26-05-101-035-0000 26-05-102-038-0000 26-05-102-038-0000 26-05-102-038-0000 26-05-102-038-0000 26-05-102-038-0000 26-05-102-038-0000 26-05-103-00000 26-05-108-001-00000 26-05-108-001-00000 26-05-108-001-00000 26-05-108-001-00000 26-05-108-001-00000 26-05-108-001-00000 26-05-108-001-00000 26-06-218-001-00000 26-06-218-001-00000 26-06-218-001-00000 26-06-321-038-00000 26-06-321-038-00000 26-06-321-038-00000 26-06-31-001-000000 26-06-31-001-0000000000000000000000000000 | 9812 S EWING AVE 9370 S BRANDON AVE 12609 S EXCHANGE AVE 3320 E 88TH ST 2814 E 87TH ST 12814 E 87TH ST 13435 S BRANDON AVE 9547 S EWING AVE 9027 S BURLEY AVE 9025 S MACKINAW AVE 3304 E 88TH ST 8840 S BURLEY AVE 8800 S BUFFALO AVE 8800 S BUFFALO AVE 8815 S BUFFALO AVE 8836 S BUFFALO AVE 8836 S BUFFALO AVE 8835 S BUFFALO AVE 8835 S BUFFALO AVE 8815 S BUFFALO AVE 8901 S BUFFALO AVE 8901 S BUFFALO AVE 8901 S BUFFALO AVE 8901 S BUFFALO AVE 8918 S BUFFALO AVE 8918 S BUFFALO AVE 8910 S BUFFALO AVE 8910 S BUFFALO AVE 8915 S BALTIMORE AVE 1312 F MACKINAW AVE 1320 E 92ND ST 8910 S BALTIMORE AVE 1325 MACKINAW AVE 13312 E 131ST ST 1336 S AWUSKEGON AVE 8454 S BURLEY AVE 12056 E 127TH ST 1316 T SIST ST 1326 T SIST ST 1326 S SIST ST 1326 S SUBRLEY AVE 12020 S BURLEY AVE 12020 S GURLEY AVE 1210 S COMMERCIAL AVE 988 S E EWING AVE 1210 S COMMERCIAL AVE 9921 S EWING AVE 1210 S COMMERCIAL AVE | Owned by City | POS-2 RS-2 RS-2 RS-2 RS-2 RS-2 RS-3 RS-2 RT-4 RT-3.5 RS-3 RT-3.5 | 10 SOUTH CHICAGO 10 EAST SIDE 10 SOUTH CHICAGO 10 SOUTH DEERING 10 EAST SIDE 10 SOUTH DEERING 10 EAST SIDE 10 SOUTH DEERING 10 SOUTH CHICAGO 10 SOUTH CHICAGO | Unverified Partially Verified Verified Verified Unverified | 9/20/1969 - 11/30/1999 |
| 26-08-102-028-0000 26-06-419-028-0000 26-03-30-60-029-0000 26-31-01-042-0000 21-31-422-039-0000 26-31-01-042-0000 26-03-310-018-0000 26-03-310-018-0000 26-03-110-008-0000 26-03-110-008-0000 26-03-102-038-0000 26-03-102-038-0000 26-03-102-038-0000 26-03-102-038-0000 26-03-103-003-0000 26-03-103-003-0000 26-03-103-003-0000 26-03-103-003-0000 26-03-103-003-0000 26-03-103-003-0000 26-03-103-003-0000 26-03-103-003-0000 26-03-103-003-0000 26-03-103-003-0000 26-03-113-023-0000 26-03-113-023-0000 26-03-113-023-0000 26-03-113-023-0000 26-03-113-023-0000 26-03-123-036-0000 26-03-123-036-0000 26-03-123-036-0000 26-03-123-036-0000 26-03-13-04-033-0000 26-03-13-04-033-0000 26-03-13-04-033-0000 26-03-13-04-033-0000 26-03-13-04-033-0000 26-03-13-04-033-0000 26-03-13-04-030-0000 26-03-13-04-0000 26-03-13-04-0000 26-03-13-04-0000 26-03-13-04-0000 26-03-13-04-0000 26-03-13-04-0000 26-03-13-04-0000 26-03-13-04-00000 26-03-104-008-0000 26-03-104-008-0000 26-03-104-008-0000 26-03-104-008-0000 26-03-104-008-0000 26-03-24-031-0000 | 9812 S EWING AVE 9370 S BRANDON AVE 12609 S EXCHANGE AVE 3320 E 88TH ST 2814 E 87TH ST 13435 S BRANDON AVE 9547 S EWING AVE 9027 S BURLEY AVE 9025 S MACKINAW AVE 3304 E 88TH ST 8845 S BURLEY AVE 8800 S BUFFALO AVE 8840 S BUFFALO AVE 8841 S BUFFALO AVE 8842 S BUFFALO AVE 8843 S BUFFALO AVE 8841 S BUFFALO AVE 8913 S BUFFALO AVE 9034 S BUFFALO AVE 9034 S BUFFALO AVE 8913 S BUFFALO AVE 8913 S BUFFALO AVE 8913 S BUFFALO AVE 8913 S BUFFALO AVE 8915 S BUFFALO AVE 9318 S BATIMORE AVE 9318 S MACKINAW AVE 9118 S MACKINAW AVE 9132 S MACKINAW AVE 9132 S BATIMORE AVE 8912 S BATIMORE AVE 8912 S BATIMORE AVE 8912 S BATIMORE AVE 10556 S AVENUE L 2956 E 127TH ST 3312 E 131ST ST 9336 S MUSKEGON AVE 8454 S BURLEY AVE 9220 S BURLEY AVE 10120 S COMMERCIAL AVE 9888 S EWING AVE 10120 S COMMERCIAL AVE 9888 S EWING AVE 10126 S CORMOMERCIAL AVE 9921 S EWING AVE 10260 S CARONDOLET AVE 2812 E 87TH ST 8739 S BUFFALO AVE | Owned by City | POS-2 RS-2 RS-2 RS-2 RS-2 RS-2 RS-2 RS-3 RS-2 RT-4 RT-3.5 RS-3 RT-3.5 RT-3.5 RT-3.5 RT-3.5 RT-3.5 RT-3.5 RT-4 RT-4 RT-4 RT-4 RT-4 RT-4 RT-4 RT-4 | 10 SOUTH CHICAGO 10 FAST SIDE 10 SOUTH CHICAGO 10 SOUTH DEERING 10 EAST SIDE | Unverified Partially Verified Verified Verified Verified Unverified | 9/20/1969 - 11/30/1999 |
| 26-08-102-028-0000 26-05-101-042-0000 21-31-422-037-0000 21-31-422-037-0000 21-31-422-039-0000 26-05-310-018-0000 26-05-310-018-0000 26-05-310-018-0000 26-05-310-018-0000 26-05-110-008-0000 26-05-102-018-0000 26-05-102-018-0000 26-05-102-018-0000 26-05-102-018-0000 26-05-102-018-0000 26-05-103-0010-0000 26-05-103-017-0000 26-05-103-017-0000 26-05-103-017-0000 26-05-113-028-0000 26-05-113-028-0000 26-05-113-028-0000 26-05-113-028-0000 26-05-113-028-0000 26-05-113-028-0000 26-05-113-028-0000 26-05-113-028-0000 26-06-218-05-0000 26-06-218-05-0000 26-06-311-0000 26-06-311-0000 26-06-311-0000 26-06-311-0000 26-06-311-0000 26-06-311-00000 26-06-311-00000 26-06-311-00000 26-06-413-040-0000 26-06-413-040-0000 26-06-413-040-0000 26-06-413-040-0000 26-06-410-008-0000 26-06-110-008-0000 26-31-10-110-00000 26-31-10-110-110-00000 26-06-225-011-00000 25-06-225-011-00000 | 9812 S EWING AVE 9370 S BRANDON AVE 12609 S EXCHANGE AVE 3320 E 88TH ST 2814 E 87TH ST 12814 E 87TH ST 13435 S BRANDON AVE 9547 S EWING AVE 9027 S BURLEY AVE 9025 S MACKINAW AVE 3304 E 88TH ST 8845 S BURLEY AVE 8800 S BUFFALO AVE 8800 S BUFFALO AVE 8838 S BUFFALO AVE 8838 S BUFFALO AVE 8838 S BUFFALO AVE 8931 S BUFFALO AVE 8901 S BUFFALO AVE 8911 S BUFFALO AVE 8911 S BUFFALO AVE 8925 S BALTIMORE AVE 8930 S BURLEY AVE 118 S MACKINAW AVE 118 S MACKINAW AVE 118 S MACKINAW AVE 1292 S SALTIMORE AVE 8912 S BALTIMORE AVE 8912 S BALTIMORE AVE 8912 S BALTIMORE AVE 8912 S BUFFALO AVE 8913 S BUFFALO AVE 8912 S BURLEY AVE 10125 S GOMMERCIAL AVE 9921 S EWING AVE 10126 S COMMERCIAL AVE 9921 S EWING AVE 10126 S COMMERCIAL AVE 9921 S EWING AVE 12600 S CARONDOLET AVE 18739 S BUFFALO AVE 9040 S HOUSTON AVE | Owned by City | POS-2 RS-2 RS-2 RS-2 RS-2 RS-2 RS-2 RT-4 C1-2 RS-3 RS-2 RT-4 RT-3.5 RT-3 | 10 SOUTH CHICAGO 10 FAST SIDE 10 SOUTH CHICAGO 10 SOUTH DEERING 10 FAST SIDE 10 SOUTH DEERING 10 FAST SIDE 10 SOUTH CHICAGO | Unverified Partially Verified Verified Partially Verified Verified Unverified | 9/20/1969 - 11/30/1999 |
| 26-08-102-028-0000 26-06-419-028-0000 26-05-101-042-0000 21-31-422-037-0000 21-31-422-037-0000 21-31-422-039-0000 26-05-310-018-0000 26-05-310-018-0000 26-05-110-008-0000 26-05-101-035-0000 26-05-102-038-0000 26-05-102-038-0000 26-05-102-038-0000 26-05-102-038-0000 26-05-102-038-0000 26-05-102-038-0000 26-05-103-00000 26-05-103-0000 26-05-103-0000 26-05-103-0000 26-05-103-0000 26-05-103-0000 26-05-103-0000 26-05-103-0000 26-05-103-0000 26-05-103-0000 26-05-103-0000 26-06-218-0000 26-06-218-0000 26-06-218-0000 26-06-218-0000 26-06-31-0000 26-06-31-0000 26-06-31-0000 26-06-31-0000 26-06-31-0000 26-06-31-0000 26-06-31-00000 26-06-31-00000 26-06-31-00000 26-06-31-00000 26-06-31-00000 26-06-413-00000 26-06-413-00000 26-06-413-00000 26-06-413-00000 26-06-413-00000 26-06-413-00000 26-06-413-00000 26-06-413-00000 26-06-413-00000 26-06-110-000000 26-06-224-031-00000 26-06-224-031-00000 26-06-224-031-00000 26-06-224-031-00000 26-06-224-031-00000 26-06-224-031-00000 26-06-224-031-00000 26-06-224-031-00000 26-06-224-031-00000 26-06-224-031-00000 26-06-224-031-00000 26-06-224-031-00000 26-06-224-031-00000 26-06-224-031-00000 | 9812 S EWING AVE 9370 S BRANDON AVE 12609 S EXCHANGE AVE 3320 E 88TH ST 2814 E 87TH ST 12814 E 87TH ST 13435 S BRANDON AVE 9547 S EWING AVE 9027 S BURLEY AVE 9025 S MACKINAW AVE 3304 E 88TH ST 8805 S BURLEY AVE 8800 S BUFFALO AVE 8800 S BUFFALO AVE 8815 S BUFFALO AVE 8836 S BUFFALO AVE 8836 S BUFFALO AVE 8836 S BUFFALO AVE 8835 S BUFFALO AVE 8815 S BUFFALO AVE 8901 S BUTLEY AVE 1132 S MACKINAW AVE 1330 E 92ND ST 8910 S BALTIMORE AVE 10556 S AVENUE L 2956 E 127TH ST 3312 E 1315T ST 3365 S MUSKEGON AVE 8454 S BURLEY AVE 2006 E 93RD ST 9224 S BURLEY AVE 2006 S BURLEY AVE 91120 S COMMERCIAL AVE 9858 S EWINIG AVE 11260 S COMMERCIAL AVE 9921 S EWINIG AVE 12600 S CARONDOLET AVE 8812 E 87TH ST 8739 S BUFFALO AVE 9000 S BALTIMORE AVE 3158 E 95TH ST | Owned by City | POS-2 RS-2 RS-2 RS-2 RS-2 RS-2 RS-3 RS-2 RT-4 RT-3.5 RS-3 RS-3 RT-3.5 RT-4 RT-4 RT-4 RT-4 RT-4 RT-4 RT-4 RT-4 | 10 SOUTH CHICAGO 10 EAST SIDE 10 SOUTH CHICAGO | Unverified Partially Verified Verified Verified Unverified | 9/20/1969 - 11/30/1999 |
| 26-08-102-028-0000 26-05-101-042-0000 21-31-422-037-0000 21-31-422-037-0000 21-31-422-039-0000 26-05-101-042-0000 26-05-310-018-0000 26-05-310-018-0000 26-05-310-018-0000 26-05-310-018-0000 26-05-102-038-0000 26-05-102-038-0000 26-05-102-038-0000 26-05-102-038-0000 26-05-103-038-0000 26-05-103-038-0000 26-05-103-038-0000 26-05-103-038-0000 26-05-103-038-0000 26-05-103-038-0000 26-05-103-038-0000 26-05-103-038-0000 26-05-103-038-0000 26-05-103-038-0000 26-05-103-038-0000 26-05-103-038-0000 26-05-113-038-0000 26-05-113-038-0000 26-06-218-038-0000 26-06-218-038-0000 26-06-218-038-0000 26-06-313-038-0000 26-06-313-038-0000 26-06-313-038-0000 26-06-313-038-0000 26-06-313-038-0000 26-06-313-038-0000 26-06-413-038-0000 26-06-413-038-0000 26-06-413-038-0000 26-06-413-040-0000 26-06-413-040-0000 26-06-113-042-0000 26-07-164-008-0000 26-08-110-048-0000 26-08-110-048-0000 26-06-215-011-010-0000 26-06-225-011-0000 26-06-225-011-0000 26-06-225-011-0000 26-06-215-110-035-0000 | 9812 S EWING AVE 9370 S BRANDON AVE 12609 S EXCHANGE AVE 3320 E 88TH ST 2814 E 87TH ST 13435 S BRANDON AVE 9547 S EWING AVE 9027 S BURLEY AVE 9025 S MACKINAW AVE 3304 E 88TH ST 8840 S BURLEY AVE 8800 S BUFFALO AVE 8840 S BUFFALO AVE 8841 S BUFFALO AVE 8842 S BUFFALO AVE 8843 S BUFFALO AVE 8841 S BUFFALO AVE 8913 S BUFFALO AVE 8913 S BUFFALO AVE 8913 S BUFFALO AVE 8913 S BUFFALO AVE 8914 S BUFFALO AVE 8915 S BUFFALO AVE 8915 S BUFFALO AVE 8935 S BUFFALO AVE 8935 S BUFFALO AVE 8936 S BUFFALO AVE 8936 S BUFFALO AVE 8936 S BUFFALO AVE 8936 S BURLEY AVE 9118 S MACKINAW AVE 9132 S MACKINAW AVE 9132 S BALTIMORE AVE 8936 S BURLEY AVE 10565 S AVENUE L 2956 E 127TH ST 3312 E 131ST ST 9356 S MUSKEGON AVE 8454 S BURLEY AVE 920 S BURLEY AVE 10120 S COMMERCIAL AVE 9888 S EWING AVE 10120 S COMMERCIAL AVE 9888 S EWING AVE 10120 S COMMERCIAL AVE 9921 S EWING AVE 10120 S CARONDOLET AVE 2812 E 87TH ST 339 S BUFFALO AVE | Owned by City | POS-2 RS-2 RS-2 RS-2 RS-2 RS-2 RS-3 RS-2 RT-4 RT-3.5 RS-3 RS-3 RT-3.5 RT-3.5 RT-3.5 RT-3.5 RT-3.5 RT-3.5 RT-4 RT-4 RT-4 RT-4 RT-4 RT-4 RT-4 RT-4 | 10 SOUTH CHICAGO 10 FAST SIDE 10 SOUTH CHICAGO | Unverified Partially Verified Verified Partially Verified Verified Unverified | 9/20/1969 - 11/30/1999 |
| 26-08-102-028-0000 26-05-101-042-0000 21-31-422-037-0000 21-31-422-039-0000 26-05-101-042-0000 21-31-422-039-0000 26-31-0018-0000 26-05-310-018-0000 26-05-310-018-0000 26-05-110-038-0000 26-05-110-038-0000 26-05-102-038-0000 26-05-102-038-0000 26-05-102-038-0000 26-05-103-038-0000 26-05-103-038-0000 26-05-103-038-0000 26-05-103-038-0000 26-05-103-038-0000 26-05-103-038-0000 26-05-103-038-0000 26-05-113-028-0000 26-05-113-028-0000 26-05-113-028-0000 26-05-113-028-0000 26-06-218-025-0000 26-06-218-025-0000 26-06-218-025-0000 26-06-321-038-0000 26-06-321-038-0000 26-06-321-038-0000 26-06-321-038-0000 26-06-321-038-0000 26-06-321-038-0000 26-06-321-038-0000 26-06-321-038-0000 26-06-413-038-0000 26-06-413-038-0000 26-06-413-039-0000 26-06-413-039-0000 26-06-413-039-0000 26-06-413-039-0000 26-06-413-039-0000 26-06-110-088-0000 26-06-110-1088-0000 26-06-224-031-0000 26-06-225-011-0106-00000 26-06-225-011-0106-00000 26-06-225-011-0106-00000 26-06-225-011-0106-00000 26-06-225-011-0106-00000 26-06-225-011-0106-00000 26-06-225-011-0106-00000 26-06-225-011-0106-00000 26-06-225-011-0106-00000 26-06-225-011-0106-00000 26-06-225-011-0106-00000 26-06-225-011-0106-00000 26-06-225-011-0106-00000 26-06-225-011-0106-00000 26-06-225-011-0106-00000 26-06-225-011-0106-00000 26-06-225-011-0000 26-06-225-011-0000 26-06-225-011-0000 26-06-225-011-0000 26-06-225-011-0000 26-06-225-011-0000 26-06-225-011-0000 26-06-225-011-0000 26-06-225-011-0000 26-06-225-011-0000 26-06-225-011-0000 26-06-225-011-0000 26-06-225-011-0000 26-06-225-011-0000 26-06-225-011-0000 26-06-225-011-0000 26-06-225-011-0000 | 9812 S EWING AVE 9370 S BRANDON AVE 12609 S EXCHANGE AVE 3320 E 88TH ST 2814 E 87TH ST 12814 E 87TH ST 13435 S BRANDON AVE 9547 S EWING AVE 9027 S BURLEY AVE 9025 S MACKINAW AVE 3046 S BUFFALO AVE 8800 S BUFFALO AVE 8800 S BUFFALO AVE 8801 S BUFFALO AVE 8838 S BUFFALO AVE 8838 S BUFFALO AVE 8838 S BUFFALO AVE 8838 S BUFFALO AVE 8931 S BUFFALO AVE 8901 S BUFFALO AVE 8911 S BUFFALO AVE 8910 S BUFFALO AVE 8921 S BUFFALO AVE 8935 S BALTIMORE AVE 8930 S BALTIMORE AVE 8930 S BALTIMORE AVE 9302 S SALTIMORE AVE 9318 S MACKINAW AVE 9118 S MACKINAW AVE 912 S BALTIMORE AVE 8912 S BALTIMORE AVE 8912 S BALTIMORE AVE 8912 S BUFFALO AVE 912 S S SUFFALO AVE 8912 S BUFFALO AVE 8912 S BUFFALO AVE 8912 S BUFFALO AVE 8912 S BUFFALO AVE 912 S S SUFFALO AVE 922 S S BURLEY AVE 1026 S COMMERCIAL AVE 9828 S EWING AVE 1026 S COMMERCIAL AVE 9921 S EWING AVE 1040 S BALTIMORE AVE 1188 E 95TH ST 18739 S BUFFALO AVE 9000 S BALTIMORE AVE 1188 E 95TH ST 1333E E BSTT ST 13326 E 88TH ST | Owned by City | POS-2 RS-2 RS-2 RS-2 RS-2 RS-2 RS-3 RS-2 RT-4 C1-2 RS-3 RS-2 RT-4 RT-3.5 | 10 SOUTH CHICAGO 10 EAST SIDE 10 SOUTH CHICAGO | Unverified Partially Verified Verified Partially Verified Verified Unverified | 9/20/1969 - 11/30/1999 |
| 26-08-102-028-0000 26-06-119-028-0000 26-05-101-042-0000 21-31-422-037-0000 21-31-422-037-0000 21-31-422-039-0000 26-05-310-018-0000 26-05-310-018-0000 26-05-310-018-0000 26-05-110-008-0000 26-05-101-035-0000 26-05-102-038-0000 26-05-102-038-0000 26-05-102-038-0000 26-05-102-038-0000 26-05-103-017-0000 26-05-103-017-0000 26-05-103-017-0000 26-05-103-017-0000 26-05-103-017-0000 26-05-103-017-0000 26-05-103-017-0000 26-05-103-017-0000 26-05-103-017-0000 26-05-103-017-0000 26-06-218-02-0000 26-06-218-02-0000 26-06-218-02-0000 26-06-218-02-0000 26-06-312-04-0000 26-06-31-04-0000 26-06-31-04-0000 26-06-31-04-0000 26-06-413-03-0000 26-06-413-03-0000 26-06-413-03-0000 26-06-413-03-0000 26-06-413-03-0000 26-06-413-03-0000 26-06-413-03-0000 26-06-413-03-0000 26-06-413-03-0000 26-06-413-03-0000 26-06-413-03-0000 26-06-413-03-0000 26-06-413-03-0000 26-06-110-008-0000 26-06-128-01-010-0000 26-06-224-031-0000 26-06-224-031-0000 26-06-225-031-0000 26-06-211-0000 26-06-117-022-0000 26-05-110-035-0000 26-05-110-035-0000 26-05-110-035-0000 26-05-110-042-0000 26-05-110-042-0000 26-05-110-035-0000 26-05-110-035-0000 26-05-110-035-0000 26-05-110-035-0000 26-05-110-035-0000 | 9812 S EWING AVE 9370 S BRANDON AVE 12609 S EXCHANGE AVE 3320 E 88TH ST 2814 E 87TH ST 12814 E 87TH ST 13435 S BRANDON AVE 9547 S EWING AVE 9027 S BURLEY AVE 9025 S MACKINAW AVE 3304 E 88TH ST 8805 S BURLEY AVE 8800 S BUFFALO AVE 8805 S BUFFALO AVE 8836 S BUFFALO AVE 8838 S BUFFALO AVE 8838 S BUFFALO AVE 8838 S BUFFALO AVE 8838 S BUFFALO AVE 8931 S BUFFALO AVE 8901 S BUFFALO AVE 8901 S BUFFALO AVE 8901 S BUFFALO AVE 8911 S BUFFALO AVE 8913 S BALTIMORE AVE 8930 S BURLEY AVE 9118 S MACKINAW AVE 3130 E 92ND ST 8910 S BALTIMORE AVE 1312 E 1315T ST 9356 S AVENUE L 2956 E 127TH ST 3312 E 1315T ST 9356 S MUSKEGON AVE 8454 S BURLEY AVE 10120 S COMMERCIAL AVE 9888 S EWING AVE 10120 S COMMERCIAL AVE 9898 S EWING AVE 10120 S COMMERCIAL AVE 9891 S EVINING AVE 12600 S CARONDOLET AVE 2812 E 87TH ST 3348 E 9TH ST 3348 E 91ST ST | Owned by City | POS-2 RS-2 RS-2 RS-2 RS-2 RS-2 RS-3 RS-2 RT-4 RT-3.5 RS-3 RS-3 RT-3.5 RT-4 RT-4 RT-4 RS-2 RT-4 RT-4 RS-2 RT-4 RS-2 RS-2 RS-2 RS-2 RS-2 RS-2 RS-1 PD 804 RS-2 RS-2 RT-4 RT-4 RT-4 RS-2 RS-2 RT-4 RS-2 RS-2 RT-4 RS-2 RS-2 RS-2 RS-1 RS-2 RS-2 RT-4 RT-4 RT-4 RT-4 RT-4 RT-4 RT-4 RT-4 | 10 SOUTH CHICAGO 10 FAST SIDE 10 SOUTH DEERING 10 SOUTH DEERING 10 SOUTH CHICAGO | Unverified Partially Verified Verified Verified Unverified | 9/20/1969 - 11/30/1999 |
| 26-08-102-028-0000 26-05-101-042-0000 21-31-422-037-0000 21-31-422-039-0000 26-05-101-042-0000 21-31-422-039-0000 26-31-0018-0000 26-05-310-018-0000 26-05-310-018-0000 26-05-110-038-0000 26-05-110-038-0000 26-05-102-038-0000 26-05-102-038-0000 26-05-102-038-0000 26-05-103-038-0000 26-05-103-038-0000 26-05-103-038-0000 26-05-103-038-0000 26-05-103-038-0000 26-05-103-038-0000 26-05-103-038-0000 26-05-113-028-0000 26-05-113-028-0000 26-05-113-028-0000 26-05-113-028-0000 26-06-218-025-0000 26-06-218-025-0000 26-06-218-025-0000 26-06-321-038-0000 26-06-321-038-0000 26-06-321-038-0000 26-06-321-038-0000 26-06-321-038-0000 26-06-321-038-0000 26-06-321-038-0000 26-06-321-038-0000 26-06-413-038-0000 26-06-413-038-0000 26-06-413-039-0000 26-06-413-039-0000 26-06-413-039-0000 26-06-413-039-0000 26-06-413-039-0000 26-06-110-088-0000 26-06-110-1088-0000 26-06-224-031-0000 26-06-225-011-0106-00000 26-06-225-011-0106-00000 26-06-225-011-0106-00000 26-06-225-011-0106-00000 26-06-225-011-0106-00000 26-06-225-011-0106-00000 26-06-225-011-0106-00000 26-06-225-011-0106-00000 26-06-225-011-0106-00000 26-06-225-011-0106-00000 26-06-225-011-0106-00000 26-06-225-011-0106-00000 26-06-225-011-0106-00000 26-06-225-011-0106-00000 26-06-225-011-0106-00000 26-06-225-011-0106-00000 26-06-225-011-0000 26-06-225-011-0000 26-06-225-011-0000 26-06-225-011-0000 26-06-225-011-0000 26-06-225-011-0000 26-06-225-011-0000 26-06-225-011-0000 26-06-225-011-0000 26-06-225-011-0000 26-06-225-011-0000 26-06-225-011-0000 26-06-225-011-0000 26-06-225-011-0000 26-06-225-011-0000 26-06-225-011-0000 26-06-225-011-0000 | 9812 S EWING AVE 9370 S BRANDON AVE 12609 S EXCHANGE AVE 3320 E 88TH ST 2814 E 87TH ST 12814 E 87TH ST 13435 S BRANDON AVE 9547 S EWING AVE 9027 S BURLEY AVE 9025 S MACKINAW AVE 3046 S BUFFALO AVE 8800 S BUFFALO AVE 8800 S BUFFALO AVE 8801 S BUFFALO AVE 8838 S BUFFALO AVE 8838 S BUFFALO AVE 8838 S BUFFALO AVE 8838 S BUFFALO AVE 8931 S BUFFALO AVE 8901 S BUFFALO AVE 8911 S BUFFALO AVE 8910 S BUFFALO AVE 8921 S BUFFALO AVE 8935 S BALTIMORE AVE 8930 S BALTIMORE AVE 8930 S BALTIMORE AVE 9302 S SALTIMORE AVE 9318 S MACKINAW AVE 9118 S MACKINAW AVE 912 S BALTIMORE AVE 8912 S BALTIMORE AVE 8912 S BALTIMORE AVE 8912 S BUFFALO AVE 912 S S SUFFALO AVE 8912 S BUFFALO AVE 8912 S BUFFALO AVE 8912 S BUFFALO AVE 8912 S BUFFALO AVE 912 S S SUFFALO AVE 922 S S BURLEY AVE 1026 S COMMERCIAL AVE 9828 S EWING AVE 1026 S COMMERCIAL AVE 9921 S EWING AVE 1040 S BALTIMORE AVE 1188 E 95TH ST 18739 S BUFFALO AVE 9000 S BALTIMORE AVE 1188 E 95TH ST 1333E E BSTT ST 13326 E 88TH ST | Owned by City | POS-2 RS-2 RS-2 RS-2 RS-2 RS-2 RS-3 RS-2 RT-4 C1-2 RS-3 RS-2 RT-4 RT-3.5 | 10 SOUTH CHICAGO 10 EAST SIDE 10 SOUTH CHICAGO | Unverified Partially Verified Verified Partially Verified Verified Unverified | 9/20/1969 - 11/30/1999 |
| 26-08-102-028-0000 26-06-119-028-0000 26-03-306-029-0000 26-05-101-042-0000 21-31-422-037-0000 21-31-422-037-0000 21-31-422-039-0000 26-05-310-018-0000 26-05-310-018-0000 26-05-110-008-0000 26-05-101-035-0000 26-05-102-038-0000 26-05-102-038-0000 26-05-102-038-0000 26-05-103-007-0000 26-05-103-007-0000 26-05-103-007-0000 26-05-103-007-0000 26-05-103-007-0000 26-05-103-007-0000 26-05-103-007-0000 26-05-103-007-0000 26-05-103-007-0000 26-05-103-007-0000 26-05-103-007-0000 26-05-113-002-0000 26-05-113-002-0000 26-05-113-002-0000 26-05-113-002-0000 26-06-218-002-0000 26-06-218-002-0000 26-06-218-002-0000 26-06-312-0000 26-06-312-00000 26-06-312-00000 26-06-413-00000 26-06-413-00000 26-06-413-000000 26-06-413-00000 26-06-413-00000 26-06-413-00000 26-06-100000 26-06-100000 26-06-100000 26-06-100000 26-06-100000 26-06-110-00000 26-06-110-00000 26-05-110-00000 26-05-110-00000 26-05-110-00000 26-05-110-00000 26-05-110-00000 26-05-110-00000 26-05-110-00000 26-05-110-00000 26-05-110-00000 26-05-110-00000 26-05-110-00000 26-05-110-000000 26-05-110-000000 26-05-110-000000 26-05-110-000000 26-05-110-000000 26-05-110-0000000 26-05-110-0000000000000000000000000000000 | 9812 S EWING AVE 9370 S BRANDON AVE 12609 S EXCHANGE AVE 3320 E 88TH ST 2814 E 87TH ST 12814 E 87TH ST 13815 S BRANDON AVE 9547 S EWING AVE 9027 S BURLEY AVE 9025 S MACKINAW AVE 3304 E 88TH ST 8804 S BURLEY AVE 8800 S BUFFALO AVE 8805 S BUFFALO AVE 8836 S BUFFALO AVE 8838 S BUFFALO AVE 8838 S BUFFALO AVE 8831 S BUFFALO AVE 8831 S BUFFALO AVE 8815 S BUFFALO AVE 8910 S BUFFALO AVE 8910 S BUFFALO AVE 8910 S BUFFALO AVE 118 S MACKINAW AVE 118 S BUFFALO AVE 118 S BUFFALO AVE 118 S S EVINIOR AVE 118 S S EVINIOR AVE 118 S S EVINIOR AVE 118 S S EWING AVE 118 S S BUFFALO AVE 118 S S BUFFALO AVE 118 S S S BUFFALO AVE 118 S S S BUFFALO AVE 118 S S S S S S S S S S S S S S S S S S | Owned by City | POS-2 RS-2 RS-2 RS-2 RS-2 RS-2 RS-3 RS-2 RT-4 RT-3.5 RS-3 RS-3 RT-3.5 RT-3.5 RT-3.5 RT-3.5 RT-3.5 RT-3.5 RT-3.5 RT-4 RT-4 RT-4 RT-4 RT-4 RT-4 RT-4 RT-4 | 10 SOUTH CHICAGO 10 FAST SIDE 10 SOUTH DEERING 10 SOUTH CHICAGO | Unverified Partially Verified Verified Verified Verified Unverified | 9/20/1969 - 11/30/1999 |
| 26-08-102-028-0000 26-05-101-042-0000 21-31-422-037-0000 21-31-422-037-0000 21-31-422-039-0000 26-05-310-018-0000 26-05-310-018-0000 26-05-310-018-0000 26-05-110-008-0000 26-05-102-018-0000 26-05-102-018-0000 26-05-102-018-0000 26-05-102-038-0000 26-05-102-038-0000 26-05-102-038-0000 26-05-103-0000 26-05-103-0000 26-05-103-0000 26-05-103-0000 26-05-103-0000 26-05-103-0000 26-05-103-0000 26-05-103-0000 26-05-103-0000 26-05-113-028-0000 26-05-113-028-0000 26-06-218-025-0000 26-06-218-025-0000 26-06-218-025-0000 26-06-321-036-0000 26-06-321-036-0000 26-06-321-036-0000 26-06-321-036-0000 26-06-313-0000 26-06-313-0000 26-06-313-0000 26-06-313-0000 26-06-313-0000 26-06-313-0000 26-06-313-0000 26-06-113-028-0000 26-06-113-028-0000 26-06-113-028-0000 26-06-113-028-0000 26-05-110-048-0000 26-05-110-048-0000 26-05-110-110-0000 26-05-110-110-00000 26-05-110-015-00000 26-05-110-015-00000 26-05-110-015-00000 26-05-110-015-00000 26-05-110-015-00000 26-05-110-015-00000 26-05-110-015-00000 26-05-110-015-00000 26-05-110-015-00000 26-05-110-015-00000 26-05-110-015-00000 26-05-110-015-00000 26-05-110-015-00000 26-05-110-015-00000 26-05-110-015-00000 26-05-110-015-00000 26-05-110-015-00000 26-05-110-015-00000 26-05-110-015-00000 26-05-110-015-00000 26-05-110-015-00000 26-05-110-015-00000 26-05-110-015-00000 26-05-110-015-00000 26-05-110-015-00000 26-05-110-015-00000 26-05-110-015-00000 26-05-110-015-00000 26-05-110-015-00000 26-05-110-015-00000 26-05-110-015-00000 26-05-110-015-00000 26-05-110-015-00000 26-05-110-015-00000 26-05-110-015-00000 26-05-110-015-00000 26-05-110-015-00000 26-05-110-015-00000 26-05-110-015-00000 26-05-110-015-00000 26-05-110-015-00000 26-05-110-015-00000 26-05-110-015-00000 26-05-110-015-00000 26-05-110-015-00000 26-05-110-015-00000 | 9812 S EWING AVE 9370 S BRANDON AVE 12609 S EXCHANGE AVE 3320 E 88TH ST 2814 E 87TH ST 12814 E 87TH ST 12814 S STH ST 12814 S STH ST 12814 S STH ST 13435 S BRANDON AVE 9547 S EWING AVE 9027 S BURLEY AVE 9025 S MACKINAW AVE 3304 E 88TH ST 8845 S BURLEY AVE 8800 S BUFFALO AVE 8800 S BUFFALO AVE 8801 S BUFFALO AVE 8838 S BUFFALO AVE 8838 S BUFFALO AVE 8838 S BUFFALO AVE 8931 S BUFFALO AVE 8901 S BUFFALO AVE 8901 S BUFFALO AVE 8901 S BUFFALO AVE 8931 S BUFFALO AVE 9332 S BALTIMORE AVE 9312 S BALTIMORE AVE 10256 E 127TH ST 3312 E 131ST ST 3356 S MUSKEGON AVE 4845 S BURLEY AVE 10120 S COMMERCIAL AVE 9821 S BURLEY AVE 10120 S COMMERCIAL AVE 9821 S EWING AVE 10260 S COMMERCIAL AVE 9921 S EWING AVE 1020 S CARONDOLET AVE 2812 E 87TH ST 8739 S BUFFALO AVE 9040 S HOUSTON AVE 9040 S HOUSTON AVE 9040 S HOUSTON AVE 9138 E 95TH ST 3348 E 91ST ST 3348 E 91ST ST 3316 E 8BITH ST 8816 S BUFFALO AVE 840 S BUFFALO AVE 840 S BUFFALO AVE 840 S BUFFALO AVE | Owned by City Ow | POS-2 RS-2 RS-2 RS-2 RS-2 RS-2 RS-3 RS-2 RT-4 C1-2 RS-3 RS-2 RT-4 RT-3.5 RT-4 RM-5 RT-4 RM-5 RS-2 RT-4 RM-5 RS-2 RT-4 RT-4 PMD 6 RS-2 RT-4 PMD 6 RS-2 RT-4 PMD 6 RS-2 RT-3.5 RT-3 | 10 SOUTH CHICAGO 10 EAST SIDE 10 SOUTH DEERING 10 SOUTH DEERING 10 SOUTH CHICAGO | Unverified Partially Verified Verified Verified Unverified | 9/20/1969 - 11/30/1999 |

| 20.000 10.000 10.0000 10.00000 10.00000 10.00000 10.00000 10.00000 10.00000 10.000000 10.000000 10.000000 10.000000 10.000000 10.000000 10.000000 10.000000 10.000000 10.000000 10.000000 10.000000 10.000000 10.0000000 10.0000000 10.0000000 10.0000000 10.0000000 10.0000000 10.00000000 10.00000000 10.00000000 10.000000000 10.000000000 10.000000000 10.000000000 10.0000000000 | | | | | | | |
|----------------------------------------------------------------------------------------------------------------------------------------------------------------------------------------------------------------------------------------------------------------------------------------------------------------------------------------------------------------------------------------------------------------------------------------------------------------------------------------------------------------------------------------------------------------------------------------------------------------------------------------------------------------------------------------------------------------------------------------------------------------------------------------------------------------------------------------------------------------------------------------------------------------------------------------------------------------------------------------------------------------------------------------------------------------------------------------------------------------------------------------------------------------------------------------------------------------------------------------------------------------------------------------------------------------------------------------------------------------------------------------------------------------------------------------------------------------------------------------------------------------------------------------------------------------------------------------------------------------------------------------------------------------------------------------------------------------------------------------------------------------------------------------------------------------------------------------------------------------------------------------------------------------------------------------------------------------------------------------------------------------------------------------------------------------------------------------------------------------------------------------------------------------------------------------------------------------------------------------------------------------------------------------------------------------------------------------------------------------------------------------------|--------------------|----------------------|-----------------|--------|------------------|--------------------|--------------|
| March Marc | | | | | | | |
| 2009-2019-2019-2019-2019-2019-2019-2019- | | | | | | | - |
| 1.1.2.1.0.0.0.0.0.0.0.0.0.0.0.0.0.0.0.0. | | | | | | | - |
| 12.25 12.25 12.25 12.25 12.25 12.25 12.25 12.25 12.25 12.25 12.25 12.25 12.25 12.25 12.25 12.25 12.25 12.25 12.25 12.25 12.25 12.25 12.25 12.25 12.25 12.25 12.25 12.25 12.25 12.25 12.25 12.25 12.25 12.25 12.25 12.25 12.25 12.25 12.25 12.25 12.25 12.25 12.25 12.25 12.25 12.25 12.25 12.25 12.25 12.25 12.25 12.25 12.25 12.25 12.25 12.25 12.25 12.25 12.25 12.25 12.25 12.25 12.25 12.25 12.25 12.25 12.25 12.25 12.25 12.25 12.25 12.25 12.25 12.25 12.25 12.25 12.25 12.25 12.25 12.25 12.25 12.25 12.25 12.25 12.25 12.25 12.25 12.25 12.25 12.25 12.25 12.25 12.25 12.25 12.25 12.25 12.25 12.25 12.25 12.25 12.25 12.25 12.25 12.25 12.25 12.25 12.25 12.25 12.25 12.25 12.25 12.25 12.25 12.25 12.25 12.25 12.25 12.25 12.25 12.25 12.25 12.25 12.25 12.25 12.25 12.25 12.25 12.25 12.25 12.25 12.25 12.25 12.25 12.25 12.25 12.25 12.25 12.25 12.25 12.25 12.25 12.25 12.25 12.25 12.25 12.25 12.25 12.25 12.25 12.25 12.25 12.25 12.25 12.25 12.25 12.25 12.25 12.25 12.25 12.25 12.25 12.25 12.25 12.25 12.25 12.25 12.25 12.25 12.25 12.25 12.25 12.25 12.25 12.25 12.25 12.25 12.25 12.25 12.25 12.25 12.25 12.25 12.25 12.25 12.25 12.25 12.25 12.25 12.25 12.25 12.25 12.25 12.25 12.25 12.25 12.25 12.25 12.25 12.25 12.25 12.25 12.25 12.25 12.25 12.25 12.25 12.25 12.25 12.25 12.25 12.25 12.25 12.25 12.25 12.25 12.25 12.25 12.25 12.25 12.25 12.25 12.25 12.25 12.25 12.25 12.25 12.25 12.25 12.25 12.25 12.25 12.25 12.25 12.25 12.25 12.25 12.25 12.25 12.25 12.25 12.25 12.25 12.25 12.25 12.25 12.25 12.25 12.25 12.25 12.25 12.25 12.25 12.25 12.25 12.25 12.2 | | | | | | | |
| 13.1.1.1.1.1.1.1.1.1.1.1.1.1.1.1.1.1.1. | | | | | | | |
| 2.5-31 MEMBERGEROON 1975 MEMBERGEROON 19 | | | | | | | = = |
| 200.000 200.000 200.000 200.000 200.000 200.000 200.000 200.000 200.000 200.000 200.000 200.000 200.000 200.000 200.000 200.000 200.000 200.000 200.000 200.000 200.000 200.000 200.000 200.000 200.000 200.000 200.000 200.000 200.000 200.000 200.000 200.000 200.000 200.000 200.000 200.000 200.000 200.000 200.000 200.000 200.000 200.000 200.000 200.000 200.000 200.000 200.000 200.000 200.000 200.000 200.000 200.000 200.000 200.000 200.000 200.000 200.000 200.000 200.000 200.000 200.000 200.000 200.000 200.000 200.000 200.000 200.000 200.000 200.000 200.000 200.000 200.000 200.000 200.000 200.000 200.000 200.000 200.000 200.000 200.000 200.000 200.000 200.000 200.000 200.000 200.000 200.000 200.000 200.000 200.000 200.000 200.000 200.000 200.000 200.000 200.000 200.000 200.000 200.000 200.000 200.000 200.000 200.000 200.000 200.000 200.000 200.000 200.000 200.000 200.000 200.000 200.000 200.000 200.000 200.000 200.000 200.000 200.000 200.000 200.000 200.000 200.000 200.000 200.000 200.000 200.000 200.000 200.000 200.000 200.000 200.000 200.000 200.000 200.000 200.000 200.000 200.000 200.000 200.000 200.000 200.000 200.000 200.000 200.000 200.000 200.000 200.000 200.000 200.000 200.000 200.000 200.000 200.000 200.000 200.000 200.000 200.000 200.000 200.000 200.000 200.000 200.000 200.000 200.000 200.000 200.000 200.000 200.000 200.000 200.000 200.000 200.000 200.000 200.000 200.000 200.000 200.000 200.000 200.000 200.000 200.000 200.000 200.000 200.000 200.000 200.000 200.000 200.000 200.000 200.000 200.000 200.000 200.000 200.000 200.000 200.000 200.000 200.000 200.0000 200.0000 200.0000 200.0000 200.0000 200.0000 | | | | | | | |
| 20 20 20 20 20 20 20 20 | | | | | | | 12/17/1969 - |
| 260-072-07-000000 | 26-05-105-011-0000 | 8927 S BUFFALO AVE | | RT-3.5 | 10 SOUTH CHICAGO | Verified | 6/19/2002 - |
| 266-57-257-2500 2005 SIGNITUDO ACT Control Cyf. C.1 10 SURT (CLINCO) Lowering C.1 | 21-31-408-038-0000 | 8409 S BAKER AVE | Owned by City - | RT-4A | 10 SOUTH CHICAGO | Unverified | = = |
| 265-1106-15000 | 26-06-225-014-0000 | | Owned by City - | | 10 SOUTH CHICAGO | Unverified | - |
| 260-01-000-0000 2013 SURLY NOT 2014 2014 2014 2014 2014 2014 2014 2014 2014 2014 2014 2014 2014 2014 2014 2014 2014 2014 2014 2014 2014 2014 2014 2014 2014 2014 2014 2014 2014 2014 2014 2014 2014 2014 2014 2014 2014 2014 2014 2014 2014 2014 2014 2014 2014 2014 2014 2014 2014 2014 2014 2014 2014 2014 2014 2014 2014 2014 2014 2014 2014 2014 2014 2014 2014 2014 2014 2014 2014 2014 2014 2014 2014 2014 2014 2014 2014 2014 2014 2014 2014 2014 2014 2014 2014 2014 2014 2014 2014 2014 2014 2014 2014 2014 2014 2014 2014 2014 2014 2014 2014 2014 2014 2014 2014 2014 2014 2014 2014 2014 2014 2014 2014 2014 2014 2014 2014 2014 2014 2014 2014 2014 2014 2014 2014 2014 2014 2014 2014 2014 2014 2014 2014 2014 2014 2014 2014 2014 2014 2014 2014 2014 2014 2014 2014 2014 2014 2014 2014 2014 2014 2014 2014 2014 2014 2014 2014 2014 2014 2014 2014 2014 2014 2014 2014 2014 2014 2014 2014 2014 2014 2014 2014 2014 2014 2014 2014 2014 2014 2014 2014 2014 2014 2014 2014 2014 2014 2014 2014 2014 2014 2014 2014 2014 2014 2014 2014 2014 2014 2014 2014 2014 2014 2014 2014 2014 2014 2014 2014 2014 2014 2014 2014 2014 2014 2014 2014 2014 2014 2014 2014 2014 2014 2014 2014 2014 2014 2014 2014 2014 2014 2014 2014 2014 2014 2014 2014 2014 2014 2014 2014 2014 2014 2014 2014 2014 2014 2014 2014 2014 2014 2014 2014 2014 2014 2014 2014 2014 2014 2014 2014 2014 2014 2014 2014 2014 2014 2014 2014 2014 2014 2014 2014 2014 2014 2014 2014 2014 2014 2014 2014 2014 2014 2014 2014 2014 2014 | 26-06-225-015-0000 | 9010 S BALTIMORE AVE | Owned by City - | RT-4 | 10 SOUTH CHICAGO | | |
| 26-05-08-08-08-08-08-08-08-08-08-08-08-08-08- | | | | | | | = = |
| 26-5-08-5-08-000 PR S S S S S S S S S | | | | | | | - |
| 25-09-09-09-09-09-09-09-09-09-09-09-09-09- | | | | | | | - |
| 25-51-25-77-2000 200-51 201-71 201-71 201-71 201-71 201-71 201-71 201-71 201-71 201-71 201-71 201-71 201-71 201-71 201-71 201-71 201-71 201-71 201-71 201-71 201-71 201-71 201-71 201-71 201-71 201-71 201-71 201-71 201-71 201-71 201-71 201-71 201-71 201-71 201-71 201-71 201-71 201-71 201-71 201-71 201-71 201-71 201-71 201-71 201-71 201-71 201-71 201-71 201-71 201-71 201-71 201-71 201-71 201-71 201-71 201-71 201-71 201-71 201-71 201-71 201-71 201-71 201-71 201-71 201-71 201-71 201-71 201-71 201-71 201-71 201-71 201-71 201-71 201-71 201-71 201-71 201-71 201-71 201-71 201-71 201-71 201-71 201-71 201-71 201-71 201-71 201-71 201-71 201-71 201-71 201-71 201-71 201-71 201-71 201-71 201-71 201-71 201-71 201-71 201-71 201-71 201-71 201-71 201-71 201-71 201-71 201-71 201-71 201-71 201-71 201-71 201-71 201-71 201-71 201-71 201-71 201-71 201-71 201-71 201-71 201-71 201-71 201-71 201-71 201-71 201-71 201-71 201-71 201-71 201-71 201-71 201-71 201-71 201-71 201-71 201-71 201-71 201-71 201-71 201-71 201-71 201-71 201-71 201-71 201-71 201-71 201-71 201-71 201-71 201-71 201-71 201-71 201-71 201-71 201-71 201-71 201-71 201-71 201-71 201-71 201-71 201-71 201-71 201-71 201-71 201-71 201-71 201-71 201-71 201-71 201-71 201-71 201-71 201-71 201-71 201-71 201-71 201-71 201-71 201-71 201-71 201-71 201-71 201-71 201-71 201-71 201-71 201-71 201-71 201-71 201-71 201-71 201-71 201-71 201-71 201-71 201-71 201-71 201-71 201-71 201-71 201-71 201-71 201-71 201-71 201-71 201-71 201-71 201-71 201-71 201-71 201-71 201-71 201-71 201-71 201-71 201-71 201-71 201-71 201-71 201-71 201-71 201-71 201-71 201-71 | | | | | | | |
| 26-59-28-28-2000 2015 2017 2017 2017 2017 2017 2017 2017 2017 2017 2017 2017 2017 2017 2017 2017 2017 2017 2017 2017 2017 2017 2017 2017 2017 2017 2017 2017 2017 2017 2017 2017 2017 2017 2017 2017 2017 2017 2017 2017 2017 2017 2017 2017 2017 2017 2017 2017 2017 2017 2017 2017 2017 2017 2017 2017 2017 2017 2017 2017 2017 2017 2017 2017 2017 2017 2017 2017 2017 2017 2017 2017 2017 2017 2017 2017 2017 2017 2017 2017 2017 2017 2017 2017 2017 2017 2017 2017 2017 2017 2017 2017 2017 2017 2017 2017 2017 2017 2017 2017 2017 2017 2017 2017 2017 2017 2017 2017 2017 2017 2017 2017 2017 2017 2017 2017 2017 2017 2017 2017 2017 2017 2017 2017 2017 2017 2017 2017 2017 2017 2017 2017 2017 2017 2017 2017 2017 2017 2017 2017 2017 2017 2017 2017 2017 2017 2017 2017 2017 2017 2017 2017 2017 2017 2017 2017 2017 2017 2017 2017 2017 2017 2017 2017 2017 2017 2017 2017 2017 2017 2017 2017 2017 2017 2017 2017 2017 2017 2017 2017 2017 2017 2017 2017 2017 2017 2017 2017 2017 2017 2017 2017 2017 2017 2017 2017 2017 2017 2017 2017 2017 2017 2017 2017 2017 2017 2017 2017 2017 2017 2017 2017 2017 2017 2017 2017 2017 2017 2017 2017 2017 2017 2017 2017 2017 2017 2017 2017 2017 2017 2017 2017 2017 2017 2017 2017 2017 2017 2017 2017 2017 2017 2017 2017 2017 2017 2017 2017 2017 2017 2017 2017 2017 2017 2017 2017 2017 2017 2017 2017 2017 2017 2017 2017 2017 2017 2017 2017 2017 2017 2017 2017 2017 2017 2017 2017 2017 2017 2017 2017 2017 2017 2017 2017 2017 2017 2017 2017 2017 20 | | | | | | | - |
| 26-05-05-05-05-05-05-05-05-05-05-05-05-05- | | | | | | | - |
| Tell | | | | | | | |
| 26-01-11-12-10-12-10-12-10-12-10-12-10-12-10-12-10-12-10-12-10-12-10-12-10-12-10-12-10-12-10-12-10-12-10-12-10-12-10-12-10-12-10-12-10-12-10-12-10-12-10-12-10-12-10-12-10-12-10-12-10-12-10-12-10-12-10-12-10-12-10-12-10-12-10-12-10-12-10-12-10-12-10-12-10-12-10-12-10-12-10-12-10-12-10-12-10-12-10-12-10-12-10-12-10-12-10-12-10-12-10-12-10-12-10-12-10-12-10-12-10-12-10-12-10-12-10-12-10-12-10-12-10-12-10-12-10-12-10-12-10-12-10-12-10-12-10-12-10-12-10-12-10-12-10-12-10-12-10-12-10-12-10-12-10-12-10-12-10-12-10-12-10-12-10-12-10-12-10-12-10-12-10-12-10-12-10-12-10-12-10-12-10-12-10-12-10-12-10-12-10-12-10-12-10-12-10-12-10-12-10-12-10-12-10-12-10-12-10-12-10-12-10-12-10-12-10-12-10-12-10-12-10-12-10-12-10-12-10-12-10-12-10-12-10-12-10-12-10-12-10-12-10-12-10-12-10-12-10-12-10-12-10-12-10-12-10-12-10-12-10-12-10-12-10-12-10-12-10-12-10-12-10-12-10-12-10-12-10-12-10-12-10-12-10-12-10-12-10-12-10-12-10-12-10-12-10-12-10-12-10-12-10-12-10-12-10-12-10-12-10-12-10-12-10-12-10-12-10-12-10-12-10-12-10-12-10-12-10-12-10-12-10-12-10-12-10-12-10-12-10-12-10-12-10-12-10-12-10-12-10-12-10-12-10-12-10-12-10-12-10-12-10-12-10-12-10-12-10-12-10-12-10-12-10-12-10-12-10-12-10-12-10-12-10-12-10-12-10-12-10-12-10-12-10-12-10-12-10-12-10-12-10-12-10-12-10-12-10-12-10-12-10-12-10-12-10-12-10-12-10-12-10-12-10-12-10-12-10-12-10-12-10-12-10-12-10-12-10-12-10-12-10-12-10-12-10-12-10-12-10-12-10-12-10-12-10-12-10-12-10-12-10-12-10-12-10-12-10-12-10-12-10-12-10-12-10-12-10-12-10-12-10-12-10-12-10-12-10-12-10-12-10-12-10-12-10-12-10-12-10-12-10-12-10-12-10-12-10-12-10-12-10-12-10-12-10-12-10-12-10-12-10-12-10-12-10-12-10-12-10-12-10-12-10-12-10-12-10-12-10-12-10-12-10-12-10-12-10-12-10-12-10-12-10-12-10-12-10-12-10-12-10-12-10-12-10-12-10-12-10-12-10-12-10-12-10-12-10-12-10-12-10-12-10-12-10-12-10-12-10-12-10-12-10-12-10-12-10-12-10-12-10-12-10-12-10-12-10-12-10-12-10-12-10-12-10-12-10-12-10-12-10-12-10-12-10-12-10-12-10-12-10-12-10-12-10-12-10-12-10-12-10-12-10-12-10-12-10-12-10-12-10-12-10-12-10-12-10-12-10-12-10-12-10-12-10-12-10-12-10-1 | | | | | | | = = |
| 26-05-18-20-20-20-00 889-5 SEPTIAO ONT | | | | | | | |
| 26.5 BLIED 26.5 SATSWEEL Owned by City 16.5 10 SATS DEC Washington 1.0054 SATSWEEL Owned by City 16.5 10 SATS DEC Washington 2.0054 SATSWEEL Owned by City 16.5 10 SATS DEC Washington 2.0054 SATSWEEL Owned by City 16.5 10 SATS DEC Washington 2.0054 SATSWEEL Owned by City 16.5 10 SATS DEC Washington 2.0054 SATSWEEL Owned by City 16.5 10 SATS DEC Washington 2.0054 SATSWEEL Owned by City 16.5 10 SATS DEC Washington 2.0054 SATSWEEL Owned by City 16.5 10 SATS DEC Washington 2.0054 SATSWEEL Owned by City 16.5 10 SATS DEC Washington 2.0054 SATSWEEL Owned by City 16.5 10 SATS DEC Washington 2.0054 SATSWEEL Owned by City 16.5 10 SATS DEC Washington 2.0054 SATSWEEL Owned by City 16.5 10 SATS DEC Washington 2.0054 SATSWEEL Owned by City 16.5 10 SATS DEC Washington 2.0054 SATSWEEL Owned by City 16.5 10 SATS DEC Washington 2.0054 SATSWEEL Owned by City 16.5 10 SATS DEC Washington 2.0054 SATSWEEL Owned by City 16.5 10 SATS DEC Washington 2.0054 SATSWEEL Owned by City 16.5 10 SATS DEC Washington 2.0054 SATSWEEL Owned by City 16.5 10 SATS DEC Washington 2.0054 SATSWEEL Owned by City 16.5 10 SATS DEC Washington 2.0054 SATSWEEL Owned by City 16.5 10 SATSWEEL Owned by City 16.5 | | | | | | | |
| 20-09-12-9-9-1-9-9-9-9-9-9-9-9-9-9-9-9-9-9-9 | 26-06-211-004-0000 | 8809 S HOUSTON AVE | Owned by City - | RS-3 | 10 SOUTH CHICAGO | Unverified | = = |
| 26.813-27.05-2000 2015 S. CAMMEN M | 26-05-308-031-0000 | 9542 S AVENUE L | Owned by City - | RS-3 | 10 EAST SIDE | Unverified | - |
| 28 88 18 67 1 5000 120 120 120 120 120 120 120 120 120 | 26-08-328-044-0000 | 10558 S AVENUE L | Owned by City - | POS-2 | | | - |
| 25-31-25-200-0000 1931 SEMINON AVE Owned by Crip 8-3 10 SEMINONICAL Unwerlinding | | 10510 S AVENUE M | Owned by City - | RS-3 | 10 EAST SIDE | Verified | 4/1/2008 - |
| 2.93.2 000.00 | | | | | | | - |
| 2-05-11-25-00-000 1931 5 (1940) 2-10-25 2-10-25 (1940) 2-10-25 (1940) 2-10-25 (1940) 2-10-25 (1940) 2-10-25 (1940) 2-10-25 (1940) 2-10-25 (1940) 2-10-25 (1940) 2-10-25 (1940) 2-10-25 (1940) 2-10-25 (1940) 2-10-25 (1940) 2-10-25 (1940) 2-10-25 (1940) 2-10-25 (1940) 2-10-25 (1940) 2-10-25 (1940) 2-10-25 (1940) 2-10-25 (1940) 2-10-25 (1940) 2-10-25 (1940) 2-10-25 (1940) 2-10-25 (1940) 2-10-25 (1940) 2-10-25 (1940) 2-10-25 (1940) 2-10-25 (1940) 2-10-25 (1940) 2-10-25 (1940) 2-10-25 (1940) 2-10-25 (1940) 2-10-25 (1940) 2-10-25 (1940) 2-10-25 (1940) 2-10-25 (1940) 2-10-25 (1940) 2-10-25 (1940) 2-10-25 (1940) 2-10-25 (1940) 2-10-25 (1940) 2-10-25 (1940) 2-10-25 (1940) 2-10-25 (1940) 2-10-25 (1940) 2-10-25 (1940) 2-10-25 (1940) 2-10-25 (1940) 2-10-25 (1940) 2-10-25 (1940) 2-10-25 (1940) 2-10-25 (1940) 2-10-25 (1940) 2-10-25 (1940) 2-10-25 (1940) 2-10-25 (1940) 2-10-25 (1940) 2-10-25 (1940) 2-10-25 (1940) 2-10-25 (1940) 2-10-25 (1940) 2-10-25 (1940) 2-10-25 (1940) 2-10-25 (1940) 2-10-25 (1940) 2-10-25 (1940) 2-10-25 (1940) 2-10-25 (1940) 2-10-25 (1940) 2-10-25 (1940) 2-10-25 (1940) 2-10-25 (1940) 2-10-25 (1940) 2-10-25 (1940) 2-10-25 (1940) 2-10-25 (1940) 2-10-25 (1940) 2-10-25 (1940) 2-10-25 (1940) 2-10-25 (1940) 2-10-25 (1940) 2-10-25 (1940) 2-10-25 (1940) 2-10-25 (1940) 2-10-25 (1940) 2-10-25 (1940) 2-10-25 (1940) 2-10-25 (1940) 2-10-25 (1940) 2-10-25 (1940) 2-10-25 (1940) 2-10-25 (1940) 2-10-25 (1940) 2-10-25 (1940) 2-10-25 (1940) 2-10-25 (1940) 2-10-25 (1940) 2-10-25 (1940) 2-10-25 (1940) 2-10-25 (1940) 2-10-25 (1940) 2-10-25 (1940) 2-10-25 (1940) 2-10-25 (1940) 2-10-25 (1940) 2-10-25 (1940) 2-10-25 (1940) 2-10-25 (1940) 2-10-25 (1940) 2-10-25 (1940) 2-10-25 (1940) 2-10-25 (1940) 2-10-25 (1940) 2-10-25 (1940) 2-10-25 (1940) 2-10-25 (1940) 2-10-25 (1940) 2-10-25 (1940) 2-10-25 (| | | | | | | |
| \$2-00-100-000 \$98.15 S.MINGO.W. \$0.000 mtg V. \$0.3 \$1.0 S.MIT. PRICES \$1.0 S.MIT. | | | | | | | - |
| 2.3-13-205-0000 BB13 SANTANDE AVE Owned by City S-3 30 SOUTH COLORDO Unwerfield | | | | | | | |
| 28-13-20-00-0000 BB15 SUMMAYE Owned by City R5-3 to SQUITT-DEFINISH Unserfield | | | | | | | - |
| \$6.00 \$1.00 \$1.00 \$1.00 \$1.00 \$1.00 \$1.00 \$1.00 \$1.00 \$1.00 \$1.00 \$1.00 \$1.00 \$1.00 \$1.00 \$1.00 \$1.00 \$1.00 \$1.00 \$1.00 \$1.00 \$1.00 \$1.00 \$1.00 \$1.00 \$1.00 \$1.00 \$1.00 \$1.00 \$1.00 \$1.00 \$1.00 \$1.00 \$1.00 \$1.00 \$1.00 \$1.00 \$1.00 \$1.00 \$1.00 \$1.00 \$1.00 \$1.00 \$1.00 \$1.00 \$1.00 \$1.00 \$1.00 \$1.00 \$1.00 \$1.00 \$1.00 \$1.00 \$1.00 \$1.00 \$1.00 \$1.00 \$1.00 \$1.00 \$1.00 \$1.00 \$1.00 \$1.00 \$1.00 \$1.00 \$1.00 \$1.00 \$1.00 \$1.00 \$1.00 \$1.00 \$1.00 \$1.00 \$1.00 \$1.00 \$1.00 \$1.00 \$1.00 \$1.00 \$1.00 \$1.00 \$1.00 \$1.00 \$1.00 \$1.00 \$1.00 \$1.00 \$1.00 \$1.00 \$1.00 \$1.00 \$1.00 \$1.00 \$1.00 \$1.00 \$1.00 \$1.00 \$1.00 \$1.00 \$1.00 \$1.00 \$1.00 \$1.00 \$1.00 \$1.00 \$1.00 \$1.00 \$1.00 \$1.00 \$1.00 \$1.00 \$1.00 \$1.00 \$1.00 \$1.00 \$1.00 \$1.00 \$1.00 \$1.00 \$1.00 \$1.00 \$1.00 \$1.00 \$1.00 \$1.00 \$1.00 \$1.00 \$1.00 \$1.00 \$1.00 \$1.00 \$1.00 \$1.00 \$1.00 \$1.00 \$1.00 \$1.00 \$1.00 \$1.00 \$1.00 \$1.00 \$1.00 \$1.00 \$1.00 \$1.00 \$1.00 \$1.00 \$1.00 \$1.00 \$1.00 \$1.00 \$1.00 \$1.00 \$1.00 \$1.00 \$1.00 \$1.00 \$1.00 \$1.00 \$1.00 \$1.00 \$1.00 \$1.00 \$1.00 \$1.00 \$1.00 \$1.00 \$1.00 \$1.00 \$1.00 \$1.00 \$1.00 \$1.00 \$1.00 \$1.00 \$1.00 \$1.00 \$1.00 \$1.00 \$1.00 \$1.00 \$1.00 \$1.00 \$1.00 \$1.00 \$1.00 \$1.00 \$1.00 \$1.00 \$1.00 \$1.00 \$1.00 \$1.00 \$1.00 \$1.00 \$1.00 \$1.00 \$1.00 \$1.00 \$1.00 \$1.00 \$1.00 \$1.00 \$1.00 \$1.00 \$1.00 \$1.00 \$1.00 \$1.00 \$1.00 \$1.00 \$1.00 \$1.00 \$1.00 \$1.00 \$1.00 \$1.00 \$1.00 \$1.00 \$1.00 \$1.00 \$1.00 \$1.00 \$1.00 \$1.00 \$1.00 \$1.00 \$1.00 \$1.00 \$1.00 \$1.00 \$1.00 \$1.00 \$1.00 \$1.00 \$1.00 \$1.00 \$1.00 \$1.00 \$1.00 \$1.00 \$1.00 \$1.00 \$1.00 \$1.00 \$1.00 \$1.00 \$1.00 \$1.00 \$1.00 \$1.00 \$1.00 \$1.00 \$1.00 \$1.00 \$1.0 | | | | | | | - |
| \$1.00.00 \$1.00.00 \$1.00.00 \$1.00.00 \$1.00.00 \$1.00.00 \$1.00.00 \$1.00.00 \$1.00.00 \$1.00.00 \$1.00.00 \$1.00.00 \$1.00.00 \$1.00.00 \$1.00.00 \$1.00.00 \$1.00.00 \$1.00.00 \$1.00.00 \$1.00.00 \$1.00.00 \$1.00.00 \$1.00.00 \$1.00.00 \$1.00.00 \$1.00.00 \$1.00.00 \$1.00.00 \$1.00.00 \$1.00.00 \$1.00.00 \$1.00.00 \$1.00.00 \$1.00.00 \$1.00.00 \$1.00.00 \$1.00.00 \$1.00.00 \$1.00.00 \$1.00.00 \$1.00.00 \$1.00.00 \$1.00.00 \$1.00.00 \$1.00.00 \$1.00.00 \$1.00.00 \$1.00.00 \$1.00.00 \$1.00.00 \$1.00.00 \$1.00.00 \$1.00.00 \$1.00.00 \$1.00.00 \$1.00.00 \$1.00.00 \$1.00.00 \$1.00.00 \$1.00.00 \$1.00.00 \$1.00.00 \$1.00.00 \$1.00.00 \$1.00.00 \$1.00.00 \$1.00.00 \$1.00.00 \$1.00.00 \$1.00.00 \$1.00.00 \$1.00.00 \$1.00.00 \$1.00.00 \$1.00.00 \$1.00.00 \$1.00.00 \$1.00.00 \$1.00.00 \$1.00.00 \$1.00.00 \$1.00.00 \$1.00.00 \$1.00.00 \$1.00.00 \$1.00.00 \$1.00.00 \$1.00.00 \$1.00.00 \$1.00.00 \$1.00.00 \$1.00.00 \$1.00.00 \$1.00.00 \$1.00.00 \$1.00.00 \$1.00.00 \$1.00.00 \$1.00.00 \$1.00.00 \$1.00.00 \$1.00.00 \$1.00.00 \$1.00.00 \$1.00.00 \$1.00.00 \$1.00.00 \$1.00.00 \$1.00.00 \$1.00.00 \$1.00.00 \$1.00.00 \$1.00.00 \$1.00.00 \$1.00.00 \$1.00.00 \$1.00.00 \$1.00.00 \$1.00.00 \$1.00.00 \$1.00.00 \$1.00.00 \$1.00.00 \$1.00.00 \$1.00.00 \$1.00.00 \$1.00.00 \$1.00.00 \$1.00.00 \$1.00.00 \$1.00.00 \$1.00.00 \$1.00.00 \$1.00.00 \$1.00.00 \$1.00.00 \$1.00.00 \$1.00.00 \$1.00.00 \$1.00.00 \$1.00.00 \$1.00.00 \$1.00.00 \$1.00.00 \$1.00.00 \$1.00.00 \$1.00.00 \$1.00.00 \$1.00.00 \$1.00.00 \$1.00.00 \$1.00.00 \$1.00.00 \$1.00.00 \$1.00.00 \$1.00.00 \$1.00.00 \$1.00.00 \$1.00.00 \$1.00.00 \$1.00.00 \$1.00.00 \$1.00.00 \$1.00.00 \$1.00.00 \$1.00.00 \$1.00.00 \$1.00.00 \$1.00.00 \$1.00.00 \$1.00.00 \$1.00.00 \$1.00.00 \$1.00.00 \$1.00.00 \$1.00.00 \$1.00.00 \$1.00.00 \$1.00.00 \$1.00.00 \$1.00.00 \$1.00.00 \$1.00.00 \$1.00.00 \$1.00.00 \$1.00.00 | | | | | | | |
| 260-549-020-000 9915-5 SBMADON AVE | | | | | | | _ |
| 2-06-06-06-00000 9818 S SURMEYA NE | | | | | | | |
| 2-66-20-20-20-20-20-20-20-20-20-20-20-20-20- | | | | | | , | 7/31/1992 - |
| 266-51-12-01-0000 921.5 SBANKDON AVE | | | | | | | |
| 26.5-11.2-10.0-0000 | 26-07-161-015-0000 | | | | | | |
| 23-31-08-00-000 2812 SERVEN DEF Covered by City SE2 10 SOUTH GISCAGO Unversified Covered by City SE2 Covered by | 26-06-412-014-0000 | 9216 S BRANDON AVE | | RS-3 | 10 SOUTH CHICAGO | Verified | |
| 21-31-12-20-00-0000 | 26-05-112-010-0000 | 9121 S BURLEY AVE | Owned by City - | RS-2 | 10 SOUTH CHICAGO | Unverified | - |
| 26-59-200-11-0000 | 21-31-408-041-0000 | 8419 S BAKER AVE | Owned by City - | | 10 SOUTH CHICAGO | | - |
| 26-51-16-0807-0000 S017 S BURLEY NE | 21-31-422-040-0000 | 2822 E 87TH ST | | | | | |
| 2-50-1310-101-0000 8122-5 SEAZMARA AVE Owned by City - RT-4 10 SOUTH CHICAGO Unwerfield - PARCELLO COMMON STATE SEATER AND AVE Owned by City - RT-4 10 SOUTH CHICAGO Unwerfield - PARCELLO COMMON STATE SEATER AND AVE Owned by City - RT-4 10 SOUTH CHICAGO Unwerfield - PARCELLO COMMON STATE SEATER AND AVE Owned by City - RT-4 10 SOUTH CHICAGO Unwerfield - PARCELLO COMMON STATE SEATER AND AVE OWNED BY CITY - RT-13-5 10 SOUTH CHICAGO Unwerfield - PARCELLO COMMON STATE SEATER AND AVE OWNED BY CITY - RT-13-5 10 SOUTH CHICAGO Unwerfield - PARCELLO COMMON STATE SEATER AND AVE OWNED BY CITY - RT-13-5 10 SOUTH CHICAGO Unwerfield - PARCELLO COMMON STATE SEATER AND AVE OWNED BY CITY - RT-14 10 SOUTH CHICAGO Unwerfield - PARCELLO COMMON STATE SEATER AND AVE OWNED BY CITY - RT-14 10 SOUTH CHICAGO Unwerfield - PARCELLO COMMON STATE SEATER AND AVE OWNED BY CITY - RT-14 10 SOUTH CHICAGO Unwerfield - PARCELLO COMMON STATE SEATER AND AVE OWNED BY CITY - RT-14 10 SOUTH CHICAGO Unwerfield - PARCELLO COMMON STATE SEATER AND AVE OWNED BY CITY - RT-14 10 SOUTH CHICAGO Unwerfield - PARCELLO COMMON STATE SEATER AND AVE OWNED BY CITY - RT-14 10 SOUTH CHICAGO Unwerfield - PARCELLO COMMON STATE SEATER AND AVE OWNED BY CITY - RT-14 10 SOUTH CHICAGO Unwerfield - PARCELLO COMMON STATE SEATER AND AVE OWNED BY CITY - RT-14 10 SOUTH CHICAGO Unwerfield - PARCELLO COMMON STATE SEATER AND AVE OWNED BY CITY - RT-14 10 SOUTH CHICAGO Unwerfield - PARCELLO COMMON STATE SEATER AND AVE OWNED BY CITY - RT-14 10 SOUTH CHICAGO Unwerfield - PARCELLO COMMON STATE SEATER AND AVE OWNED BY CITY - RT-14 10 SOUTH CHICAGO Unwerfield - PARCELLO COMMON STATE SEATER AND AVE OWNED BY CITY - RT-14 10 SOUTH CHICAGO Unwerfield - PARCELLO COMMON STATE SEATER AND AVE OWNED BY CITY - RT-14 10 SOUTH CHICAGO Unwerfield - PARCELLO COMMON STATE SEATER AND AVE OWNED BY CITY - RT-14 10 SOUTH CHICAGO Unwerfield - PARCELLO COMMON STATE SEATER AND AVE OWNED BY CITY - RT-14 10 SOUTH CHICAGO Unwerfield - PARCELLO COMMON STATE SEATER AND AVE OWNED BY CITY - RT-14 10 SOUTH CHICAGO UNWERFIE | | | | | | | - |
| 26-05-12-03-20-0000 872-5 SECAMARA AVE 0-06-01-01-0000 872-5 SECAMARA AVE 0-06-01-01-0000 872-5 SECAMARA AVE 0-06-01-01-01-0000 872-5 SECAMARA AVE 0-06-01-01-01-01-0000 872-5 SECAMARA AVE 0-06-01-01-01-01-0000 872-5 SECAMARA AVE 0-06-01-01-01-01-0000 972-5 SECAMARA AVE 0-06-01-01-01-01-0000 972-5 SECAMARA AVE 0-06-01-01-01-01-01-01-01-01-01-01-01-01-01- | | | | | | | - |
| 2-6-0-12-01-00-0000 | | | | | | | 7/10/2002 - |
| 2-69-130-240-00000 S82 S BUFFARD AVE | | | | | | | - |
| 2-6-0-18 (0.33-0.000 9.038 S BUFFALO AVE 0.0med by City 8-3 10. SOUTH CHICAGO 0.0merflined - - - - 2-6-0-15 (0.415 (0.415 (0.415 (0.415 (0.415 (0.415 (0.415 (0.415 (0.415 (0.415 (0.415 (0.415 (0.415 (0.415 (0.415 (0.415 (0.415 (0.415 (0.415 (0.415 (0.415 (0.415 (0.415 (0.415 (0.415 (0.415 (0.415 (0.415 (0.415 (0.415 (0.415 (0.415 (0.415 (0.415 (0.415 (0.415 (0.415 (0.415 (0.415 (0.415 (0.415 (0.415 (0.415 (0.415 (0.415 (0.415 (0.415 (0.415 (0.415 (0.415 (0.415 (0.415 (0.415 (0.415 (0.415 (0.415 (0.415 (0.415 (0.415 (0.415 (0.415 (0.415 (0.415 (0.415 (0.415 (0.415 (0.415 (0.415 (0.415 (0.415 (0.415 (0.415 (0.415 (0.415 (0.415 (0.415 (0.415 (0.415 (0.415 (0.415 (0.415 (0.415 (0.415 (0.415 (0.415 (0.415 (0.415 (0.415 (0.415 (0.415 (0.415 (0.415 (0.415 (0.415 (0.415 (0.415 (0.415 (0.415 (0.415 (0.415 (0.415 (0.415 (0.415 (0.415 (0.415 (0.415 (0.415 (0.415 (0.415 (0.415 (0.415 (0.415 (0.415 (0.415 (0.415 (0.415 (0.415 (0.415 (0.415 (0.415 (0.415 (0.415 (0.415 (0.415 (0.415 (0.415 (0.415 (0.415 (0.415 (0.415 (0.415 (0.415 (0.415 (0.415 (0.415 (0.415 (0.415 (0.415 (0.415 (0.415 (0.415 (0.415 (0.415 (0.415 (0.415 (0.415 (0.415 (0.415 (0.415 (0.415 (0.415 (0.415 (0.415 (0.415 (0.415 (0.415 (0.415 (0.415 (0.415 (0.415 (0.415 (0.415 (0.415 (0.415 (0.415 (0.415 (0.415 (0.415 (0.415 (0.415 (0.415 (0.415 (0.415 (0.415 (0.415 (0.415 (0.415 (0.415 (0.415 (0.415 (0.415 (0.415 (0.415 (0.415 (0.415 (0.415 (0.415 (0.415 (0.415 (0.415 (0.415 (0.415 (0.415 (0.415 (0.415 (0.415 (0.415 (0.415 (0.415 (0.415 (0.415 (0.415 (0.415 (0.415 (0.415 (0.415 (0.415 (0.415 (0.415 (0.415 (0.415 (0.415 (0.415 (0.415 (0.415 (0.415 (0.415 (0.415 (0.415 (0.415 (0.415 (0.415 (0.415 (0.415 (0.415 (0.415 (0.415 (0.415 (0.415 (0.415 (0.415 (0.415 (0.415 (0.415 (0.415 (0.415 (0.415 (0.415 (0.415 (0.415 (0.415 (0.415 (0.415 (0.415 (0.415 (0.415 (0.415 (0.415 (0.415 (0.415 (0.415 (0.415 (0.415 (0.415 (0.415 (0.415 (0.415 (0.415 (0.415 (0.415 (0.415 (0.415 (0.415 (0.415 (0.415 (0.415 (0.415 (0.415 (0.415 (0.415 (0.415 (0.415 (0.415 (0. | | | | | | | - |
| 5-06-195-101-000000 | | | | | | | |
| 2-60-513-00-10000 SB1 S BALTMORE AVE | | | | | | | |
| 2-60-62210-01-0000 | | | | | | | = = |
| 5-66-22/0-15-0000 | | | | | | | |
| 26-03-13-00-0000 8943 SBRANDON AVE Owned by City - RT-4 10 SOUTH CHICAGO Unverified - Co-51-13-03-00-0000 9128 S MACKINAW AVE Owned by City - RT-4 10 SOUTH CHICAGO Unverified - C-50-51-13-03-00-000 305 € 29/10 ST Owned by City - RT-5 10 SOUTH CHICAGO Unverified - C-50-51-13-03-00-000 805 € 29/10 ST Owned by City - RT-5 10 SOUTH CHICAGO Unverified - C-50-51-13-03-00-000 805 € 29/10 ST Owned by City - RT-5 10 SOUTH CHICAGO Unverified - C-50-51-13-03-00-000 805 SBALTIMORE AVE Owned by City - RT-5 10 SOUTH CHICAGO Unverified - C-50-51-13-03-00-000 805 SBALTIMORE AVE Owned by City - RT-5 10 SOUTH CHICAGO Unverified - C-50-51-13-00-00-000 815 S BURLEY AVE Owned by City - RT-5 10 SOUTH CHICAGO Unverified - C-50-51-13-00-00-000 815 S BURLEY AVE Owned by City - RT-5 10 SOUTH CHICAGO Unverified - C-50-51-13-00-00-00-00 815 S BURLEY AVE Owned by City - RT-5 10 SOUTH CHICAGO Unverlied - C-50-51-13-00-00-00-00 815 S BURLEY AVE Owned by City - RT-5 10 SOUTH CHICAGO Unverlied - C-50-64-12-00-00-00-00-00-00-00-00-00-00-00-00-00 | | | | | | | - |
| 26-05-113-026-0000 9128 S MACKINAW NE | | | | | | | |
| 26-05-131-30-34-0000 336 E 92ND ST | 26-05-113-006-0000 | 3319 E 91ST ST | | RS-2 | 10 SOUTH CHICAGO | Unverified | = = |
| 26-05-113-039-0000 3316 F SYND ST | 26-05-113-026-0000 | 9128 S MACKINAW AVE | Owned by City - | RT-4 | 10 SOUTH CHICAGO | Unverified | - |
| 2-66-218-024-0000 8908 5 BALTMORE AVE | | | | | | | |
| 26-18-21-009-0000 108.21 S BURLEY AVE | | | | | | | - |
| 21-32-201-016-0000 | | | | | | | - |
| 1-23-208-070-000 | | | | | | | |
| 21-32-208-007-0000 SS17 SBANDON AVE Owned by City S-2 10 SOUTH CHICAGO Unverified - - | | | | | | | - |
| 26-66-113-004-0000 321.1 E 92ND ST | | | | | | | |
| 26-06-112-004-0000 3106 E 92ND ST | | | | | | | |
| 2605-113-042-0000 3316 E 92ND ST | | | , , | | | | |
| 26-08-110-009-0000 99.25 EWING AVE Owned by City - 83-1 10 EAST SIDE Verified 10/6/2015 - 26-05-102-07-0000 8810 S BUFFALO AVE Owned by City - 87-3 10 SOUTH CHICAGO Unverified - - - | | | | | | | 10/24/2000 - |
| 26-51-102-027-0000 | 21-32-208-030-0000 | 8556 S BURLEY AVE | Owned by City - | RT-4 | 10 SOUTH CHICAGO | Verified | 10/30/2000 - |
| 21-31-407-001-0000 | 26-08-110-009-0000 | 9925 S EWING AVE | | | | | |
| 21-31-408-036-0000 8421 S BAKER AVE Owned by City - RT-4A 10 SOUTH CHICAGO Unverified - 21-31-408-042-0000 8421 S BAKER AVE Owned by City - RT-4A 10 SOUTH CHICAGO Unverified - 21-31-408-045-0000 8425 S BAKER AVE Owned by City - RT-4A 10 SOUTH CHICAGO Unverified - 21-31-408-045-0000 8404 S BAKER AVE Owned by City - RT-4A 10 SOUTH CHICAGO Unverified - 26-05-102-031-0000 8818 S BUFFALO AVE Owned by City - RT-3.5 10 SOUTH CHICAGO Unverified - 26-05-102-031-0000 8820 S BUFFALO AVE Owned by City - RT-3.5 10 SOUTH CHICAGO Unverified - 26-05-102-031-0000 8717 S COMMERCIAL AVE Owned by City - RT-3.5 10 SOUTH CHICAGO Unverified - 26-05-102-031-0000 8717 S COMMERCIAL AVE Owned by City - RT-3.5 10 SOUTH CHICAGO Unverified - 26-05-109-011-0000 9003 S BUFFALO AVE Owned by City - RS-2 10 SOUTH CHICAGO Unverified - 26-05-109-011-0000 9003 S BUFFALO AVE Owned by City - RS-2 10 SOUTH CHICAGO Unverified - 26-05-109-011-0000 308 E 91ST ST Owned by City - RS-2 10 SOUTH CHICAGO Unverified - 26-05-109-031-0000 308 E 91ST ST Owned by City - RS-2 10 SOUTH CHICAGO Unverified - 26-05-109-035-0000 3316 E 91ST ST Owned by City - RS-2 10 SOUTH CHICAGO Unverified - 26-05-109-035-0000 8854 S BUFFALO AVE Owned by City - RT-3.5 10 SOUTH CHICAGO Unverified - 26-05-103-0000 8849 S BUFFALO AVE Owned by City - RT-3.5 10 SOUTH CHICAGO Unverified - 26-05-105-014-0000 8933 S BUFFALO AVE Owned by City - RT-3.5 10 SOUTH CHICAGO Unverified - 26-05-105-010-0000 8933 S BUFFALO AVE Owned by City - RT-3.5 10 SOUTH CHICAGO Unverified - 26-05-105-001-0000 8933 S BUFFALO AVE Owned by City - RT-3.5 10 SOUTH CHICAGO Unverified - 26-05-105-001-0000 8933 S BUFFALO AVE Owned by City - RT-3.5 10 SOUTH CHICAGO Unverified - 26-05-105-001-0000 8933 S BUFFALO AVE Owned by City - RT-3.5 10 SOUTH CHICAGO Unverified - 26-05-105-001-0000 8933 S BUFFALO AVE Owned by City - RT-4 10 SOUTH CHICAGO Unverified - 21-32-206-001-0000 8934 S BUREY AVE Owned by City - RT-4 10 SOUTH CHICAGO Unverified - 21-32-206-001-0000 8934 S BUREY AVE Owned by City - RT-4 10 SOUTH CHICAGO Unverified | | | | | | | - |
| 21-31-408-042-0000 | | | | | | | - |
| 21-31-408-045-0000 8425 S BAKER AVE Owned by City - RT-4A 10 SOUTH CHICAGO Unverified | | | | | | | = = |
| 21-31-415-002-0000 8404 \$ BAKER AVE Owned by City - RT-4. 10 SOUTH CHICAGO Unverified - 26-05-102-030-0000 8818 \$ BUFFALO AVE Owned by City - RT-3.5 10 SOUTH CHICAGO Unverified - 26-05-102-030-0000 8820 \$ BUFFALO AVE Owned by City - RT-3.5 10 SOUTH CHICAGO Unverified - 26-06-203-007-0000 8717 \$ COMMERCIAL AVE Owned by City - RT-3.5 10 SOUTH CHICAGO Unverified - 26-05-109-012-0000 9033 \$ BUFFALO AVE Owned by City - RS-2 10 SOUTH CHICAGO Unverified - 26-05-109-012-0000 9006 \$ MACKINAW AVE Owned by City - RS-2 10 SOUTH CHICAGO Unverified - 26-05-109-031-0000 3308 E 915T ST Owned by City - RS-2 10 SOUTH CHICAGO Unverified - 26-05-109-031-0000 3308 E 915T ST Owned by City - RS-2 10 SOUTH CHICAGO Unverified - 26-05-109-035-0000 3316 E 915T ST Owned by City - RS-2 10 SOUTH CHICAGO Unverified - 26-05-109-035-0000 8854 \$ BUFFALO AVE Owned by City - RS-2 10 SOUTH CHICAGO Unverified - 26-05-103-020-0000 8849 \$ BUFFALO AVE Owned by City - RT-3.5 10 SOUTH CHICAGO Unverified - 26-05-103-020-0000 8849 \$ BUFFALO AVE Owned by City - RT-3.5 10 SOUTH CHICAGO Unverified - 26-05-105-015-0000 8933 \$ BUFFALO AVE Owned by City - RT-3.5 10 SOUTH CHICAGO Unverified - 26-05-105-015-0000 8935 \$ BUFFALO AVE Owned by City - RT-3.5 10 SOUTH CHICAGO Unverified - 26-05-105-015-0000 8935 \$ BUFFALO AVE Owned by City - RT-3.5 10 SOUTH CHICAGO Unverified - 26-05-105-005-0000 8932 \$ BALTIMORE AVE Owned by City - RT-3.5 10 SOUTH CHICAGO Unverified - 26-05-100-004-0000 8717 \$ BURLEY AVE Owned by City - RT-4 10 SOUTH CHICAGO Unverified - 26-05-100-004-0000 8717 \$ BURLEY AVE Owned by City - RT-4 10 SOUTH CHICAGO Unverified - 21-32-205-003-0000 8540 \$ BURLEY AVE Owned by City - RT-4 10 SOUTH CHICAGO Unverified - 21-32-205-003-0000 8540 \$ BURLEY AVE Owned by City - RT-4 10 SOUTH CHICAGO Unverified - 21-32-205-003-0000 8540 \$ BURLEY AVE Owned by City - RT-4 10 SOUTH CHICAGO Unverified - 21-32-205-003-0000 850 \$ BALTIMORE AVE Owned by City - RT-4 10 SOUTH CHICAGO Unverified - 25-05-05-0000 10711 \$ HOXEN AVE Owned by City - RS-3 10 SOUTH CHICAGO Unverified | | | | | | | - |
| 26-05-102-030-0000 8818 S BUFFALO AVE Owned by City - RT-3.5 10 SOUTH CHICAGO Unverified | | | | | | | - |
| 26-05-102-031-0000 8820 S BUFFALO AVE Owned by City - RT-3.5 10 SOUTH CHICAGO Unverified | | | | | | | - |
| 26-06-203-007-0000 8717 \$ COMMERCIAL AVE Owned by City - 81-2 10 SOUTH CHICAGO Unverified - 26-05-109-012-0000 9033 \$ BUFFALO AVE Owned by City - 85-2 10 SOUTH CHICAGO Unverified - 26-05-109-019-0000 9006 \$ MACKINAW AVE Owned by City - 85-2 10 SOUTH CHICAGO Unverified - 26-05-109-031-0000 3308 £ 91ST ST Owned by City - 85-2 10 SOUTH CHICAGO Unverified - 26-05-109-035-0000 3316 £ 91ST ST Owned by City - 85-2 10 SOUTH CHICAGO Unverified - 26-05-109-035-0000 8854 \$ BUFFALO AVE Owned by City - 85-2 10 SOUTH CHICAGO Unverified - 26-05-103-026-0000 8849 \$ BUFFALO AVE Owned by City - 87-3.5 10 SOUTH CHICAGO Unverified - 26-05-103-0120-0000 8933 \$ BUFFALO AVE Owned by City - 87-3.5 10 SOUTH CHICAGO Unverified - 26-05-105-014-0000 8935 \$ BUFFALO AVE Owned by City - 87-3.5 10 SOUTH CHICAGO Unverified - 26-05-105-015-0000 8935 \$ BUFFALO AVE Owned by City - 87-3.5 10 SOUTH CHICAGO Unverified - 26-05-105-015-0000 8935 \$ BUFFALO AVE Owned by City - 87-3.5 10 SOUTH CHICAGO Unverified - 26-05-105-015-0000 8935 \$ BUFFALO AVE Owned by City - 87-3.5 10 SOUTH CHICAGO Unverified - 26-05-100-004-0000 8932 \$ BALTIMORE AVE Owned by City - 87-4 10 SOUTH CHICAGO Unverified - 26-05-100-004-0000 8717 \$ BURLEY AVE Owned by City - 87-4 10 SOUTH CHICAGO Unverified - 26-05-100-004-0000 8717 \$ BURLEY AVE Owned by City - 87-4 10 SOUTH CHICAGO Unverified - 21-32-205-003-0000 8438 \$ BURLEY AVE Owned by City - 87-4 10 SOUTH CHICAGO Unverified - 21-32-205-003-0000 8540 \$ BURLEY AVE Owned by City - 87-4 10 SOUTH CHICAGO Unverified - 21-32-205-003-0000 8540 \$ BURLEY AVE Owned by City - 87-4 10 SOUTH CHICAGO Unverified - 21-32-205-003-0000 8540 \$ BURLEY AVE Owned by City - 87-4 10 SOUTH CHICAGO Unverified - 25-05-05-037-0000 8505 \$ BALTIMORE AVE Owned by City - 87-3 10 SOUTH CHICAGO Unverified - 25-05-05-037-0000 8505 \$ BALTIMORE AVE Owned by City - 88-3 10 SOUTH CHICAGO Unverified - 25-05-05-037-0000 805 \$ BALTIMORE AVE Owned by City - 88-3 10 SOUTH CHICAGO Unverified - 25-05-05-05-0000 10711 \$ HOXIX AVE Owned by City - 88-3 10 SOUTH CHICAGO Unverifi | | | | | | | - |
| 26-05-109-012-0000 9033 S BUFFALO AVE Owned by City - RS-2 10 SOUTH CHICAGO Unverified | | | | | | | - |
| 26-05-109-019-0000 9006 S MACKINAW AVE Owned by City - RS-2 10 SOUTH CHICAGO Unverified | | | | | | | - |
| 26-05-109-031-0000 3308 E 91ST ST Owned by City - RS-2 10 SOUTH CHICAGO Unverified | | | | | | | - |
| 26-05-109-035-0000 3316 E 91ST ST Owned by City - RS-2 10 SOUTH CHICAGO Unverified | | | | | | | - |
| 26-05-102-045-0000 8854 S BUFFALO AVE Owned by City - RT-3.5 10 SOUTH CHICAGO Unverified | | | | | | | - |
| 26-05-105-014-0000 8933 S BUFFALO AVE Owned by City - RT-3.5 10 SOUTH CHICAGO Unverified | | | | RT-3.5 | | Unverified | = = |
| 26-05-105-015-0000 8935 S BUFFALO AVE Owned by City - RT-3.5 10 SOUTH CHICAGO Unverified | | | | | | | - |
| 26-06-219-005-0000 8923 S BALTIMORE AVE Owned by City - RT-4 10 SOUTH CHICAGO Unverified - - - - - - - - - - - - - - - - - - - - - - - - - - - - - - - - - - - - - - - - - - - - - - - - - - - - - - - - - - - - - - - - - - - - - - - - - - - - - - - - - - - - - - - - - - - - - - - - | | | | | | | - |
| 26-05-100-004-0000 8717 S BURLEY AVE Owned by City - RT-4 10 SOUTH CHICAGO Unverified | | | | | | | = = |
| 26-18-206-012-0000 10729 S BUFFALO AVE Owned by City - RS-2 10 EAST SIDE Unverified | | | | | | | - |
| 21-32-204-039-0000 8438 S BURLEY AVE Owned by City - RT-4 10 SOUTH CHICAGO Unverified - - - - - - - - - - - - - - - - - - - - - - - - - - - - - - - - - - - - - - - - - - - - - - - - - - - - - - - - - - - - - - - - - - - - - - - - - - - - - - - - - - - - - - - - - - - - - - - - | | | | | | | - |
| 21-32-205-003-0000 8405 \$ BURLEY AVE Owned by City - RT-4 10 SOUTH CHICAGO Unverified | | | | | | | - |
| 21-32-208-024-0000 8540 S BURLEY AVE Owned by City - RT-4 10 SOUTH CHICAGO Unverified | | | | | | | - |
| 26-06-612-025-0000 9242 S BRANDON AVE Owned by City - RS-3 10 SOUTH CHICAGO Unverified - - - - - - - - - - - - - - - - - - - - - - - - - - - - - - - - - - - - - - - - - - - - - - - - - - - - - - - - - - - - - - - - - - - - - - - - - - - - - - - - - - - - - - - - - - - - - - - - | | | | | | | - |
| 21-31-428-002-0000 8605 S BALTIMORE AVE Owned by City - RS-3 10 SOUTH CHICAGO Unverified - - 25-13-206-005-0000 10711 S HOXIE AVE Owned by City - RS-3 10 SOUTH DEERING Unverified - - 26-06-211-003-0000 8807 S HOUSTON AVE Owned by City - B3-2 10 SOUTH CHICAGO Partially Verified - - 26-05-105-037-0000 8934 S MACKINAW AVE Owned by City - RS-2 10 SOUTH CHICAGO Unverified - - 26-06-413-036-0000 3220 E 93RD ST Owned by City - B2-2 10 SOUTH CHICAGO Partially Verified - | | | | | | | - |
| 25-13-206-005-0000 10711 S HOXIE AVE Owned by City - RS-3 10 SOUTH DEERING Unverified - - - - - - - - - - - - - - - - - - - - - - - - - - - - - - - - - - - - - - - - - - - - - - - - - - - - - - - - - - - - - - - - - - - - - - - - - - - - - - - - - - - - - - - - - - - - - - - - | | | | | | | _ |
| 26-06-211-003-0000 8807 S HOUSTON AVE Owned by City - B3-2 10 SOUTH CHICAGO Partially Verified - - - - - - - - - - - - - - - - - - - - - - - - - - - - - - - - - - - - - - - - - - - - - - - - - - - - - - - - - - - - - - - - - - - - - - - - - - - - - - - - - - - - - - - - - - - - - - - - <td></td> <td></td> <td></td> <td></td> <td></td> <td></td> <td>-</td> | | | | | | | - |
| 26-05-105-037-0000 8934 \$ MACKINAW AVE Owned by City - RS-2 10 SOUTH CHICAGO Unverified 26-06-413-036-0000 3220 E 93RD ST Owned by City - B2-2 10 SOUTH CHICAGO Partially Verified | | | | | | | - |
| 26-06-413-036-0000 3220 E 93RD ST Owned by City - B2-2 10 SOUTH CHICAGO Partially Verified | | | | | | | - |
| 26-05-106-008-0000 8923 S MACKINAW AVE Owned by City - RS-2 10 SOUTH CHICAGO Partially Verified | | | Owned by City - | | | | - |
| | 26-05-106-008-0000 | 8923 S MACKINAW AVE | Owned by City - | RS-2 | 10 SOUTH CHICAGO | Partially Verified | - |
| | | | | | | | |

| 26-05-113-031-0000 | 9142 S MACKINAW AVE | Owned by City - | RM-5 | 10 SOUTH CHICAGO | Unverified | - | _ |
|--------------------------------------------------------------------------------------------------------------------------------------------------------------------------------------------------------------------------------------------------------------------------------------------------------------------------------------------------------------------------------------------------------------------------------------------------------------------------------------------------------------------------------------------------------------------------------------------------------------------------------------------------------------------------------------------------------------------------------------------------------------------------------------------------------------------------------------------------------------------------------------------------------------------------------------------------------------------------------------------------------------------------------------------------------------------------------------------------------------------------------------------------------------------------------------------------------------------------------------------------------------------------------------------------------------------------------------------------------------------------------------------------------------------------------------------------------------------------------------------------------------------------------------------------------------------------------------------------------------------------------------------------------------------------------------------------------------------------------|--------------------------------------------------------------------------------------------------------------------------------------------------------------------------------------------------------------------------------------------------------------------------------------------------------------------------------------------------------------------------------------------------------------------------------------------------------------------------------------------------------------------------------------------------------------------------------------------------------------------------------------------------------------------------------------------------------------------------------------------------------------------------------------------------------------------------------------------------------------------------------------------------------------------------------------------------------------------------------------------------------------------------------------------------------------------------------------------------------------------------------------------------------------------------------------------------------------------------------------------------------------------------------------------------------------------------------------------------------------------------------------------------------------------------------------------------------------------------------------------------------------------------------------------------------------------------------------------------------------------------------------------------------------------------------------------------------------------------------------------------------------------------------------------------------------------------------------------------------------------------------------------------------------------------------------------------------------------------------------------------------------------------------------------------------------------------------------------------------------------------------|--------------------------------------------------------------------------------------------------------------------------------------------------------------------------------------------------------------------------------------------------------------------------------------------------------------------------------------------------------------------------------------------------------------------------------------------------------------------------------------------------------------------------------------------------------------------------------------------------------------------------------------------------------------------------------------------------------------------------------------------------------------------------------------------------------------------------------------------------------------------------------------------------------------------------------------------------------------------------------------------------------------------------------------------------------------------------------------------------------------------------------------------------------------------------------------------------------------------------------------------------------------------------------------------------------------------------------------------------------------------------------------------------------------------------------------------------------------------------------------------------------------------------------------------------------------------------------------------------------------------------------------------------------------------------------------------------------------------------------------------------------------------------------------------------------------------------------------------------------------------------------------------------------------------------------------------------------------------------------------------------------------------------------------------------------------------------------------------------------------------------------|------------------------------------------------------------------------------------------------------------------------------------------------------------------------------------------------------------------------------------------------------------------------------------------------------------------------------------------------------------------------------------------------------------------------------------------------------------------------------------------------------------------------------------------------------------------------------------------------------------------------------------------------------------------------------------------------------------------------------------------------------|--------------------------------------------------------------------------------------------------------------------------------------------------------------------------------------------------------------------------------------------------------------------------------------------------------------------------------------------------------------------------------------------------------------------------------------------------------------------------------------------------------------------------------------------------------------------------------------------------------------------------------------------------------------------------------------------------------------------------------------------------------------------------------------------------------------------------------------------------------------------------------------------------------------------------------------------------------------------------------------------------------------------------------------------------------------------------------------------------------------------------------------------------------------------------------------------------------------------------------------------------------------------------------------------------------------------------------------------------------------------------------------------------------------------------------------------------------------------------------------------------------------------------------------------------------------------------------------------------------------------------------------------------------------------------------------------------------------------------------------------------------------------------------------------------------------------------------------------------------------------------------------------------------------------------------------------------------------------------------------------------------------------------------------------------------------------------------------------------------------------------------|----------------------------------------------------------------------------------------------------------------------------------------------------------------------------------------------------------------------------------------------------------------------------------------------------------------------------------------------------------------------------------------------------------------------------------------------------------------------------------------------------------------------------------------------------------------------------------------------------------------------------------------------------------------------------------------------------------------------------------------------------------------------------------------------------------------------------------------------------------------------------------------------------------------------------------------------------------------------------------------------------------------------------------------------------------|----------------------------|---|
| 26-30-306-026-0000 | 2954 E 127TH ST | Owned by City - | RS-2 | 10 SOUTH DEERING | Partially Verified | - | - |
| 26-05-102-008-0000 | 8819 S BURLEY AVE | Owned by City - | RT-4 | 10 SOUTH CHICAGO | Unverified | - | - |
| 26-05-107-041-0000 | 8948 S LAKE SHORE DR | Owned by City - | RS-2 | 10 SOUTH CHICAGO | Partially Verified | - | - |
| 26-06-220-046-0000 | 3200 E 90TH ST | Owned by City - | RT-4 | 10 SOUTH CHICAGO | Unverified | - | - |
| 26-05-101-039-0000 | 3312 E 88TH ST | Owned by City - | RS-2 | 10 SOUTH CHICAGO | Partially Verified | - | - |
| 21-32-202-023-0000 | 8355 S BUFFALO AVE | Owned by City - | RT-4 | 10 SOUTH CHICAGO | Partially Verified | - | - |
| 26-19-206-001-0000 | 11701 S BURLEY AVE | Owned by City - | PMD 6 | 10 HEGEWISCH 10 SOUTH CHICAGO | Unverified | - | - |
| 21-32-205-038-0000 | 8440 S BUFFALO AVE 9246 S BALTIMORE AVE | Owned by City - | RT-4 | 10 SOUTH CHICAGO | Unverified Unverified | - | - |
| 26-06-411-044-0000 26-05-105-038-0000 | 8936 S MACKINAW AVE | Owned by City - Owned by City - | M1-2 RS-2 | 10 SOUTH CHICAGO | Unverified | - | - |
| 21-31-423-040-0000 | 2848 E 87TH ST | Owned by City - | B3-2 | 10 SOUTH CHICAGO | Unverified | | - |
| 26-07-164-004-0000 | 10110 S COMMERCIAL AVE | Owned by City - | RS-2 | 10 SOUTH DEERING | Unverified | _ | _ |
| 26-05-103-027-0000 | 8808 S MACKINAW AVE | Owned by City - | RS-2 | 10 SOUTH CHICAGO | Unverified | _ | _ |
| 21-31-415-003-0000 | 8406 S BAKER AVE | Owned by City - | RT-4A | 10 SOUTH CHICAGO | Partially Verified | - | _ |
| 26-18-211-005-0000 | 10811 S BURLEY AVE | Owned by City - | M1-2 | 10 EAST SIDE | Unverified | - | _ |
| 26-05-100-005-0000 | 8721 S BURLEY AVE | Owned by City - | RT-4 | 10 SOUTH CHICAGO | Unverified | - | - |
| 26-08-109-001-0000 | 9901 S AVENUE L | Owned by City - | RS-3 | 10 EAST SIDE | Unverified | - | - |
| 26-07-164-003-0000 | 10108 S COMMERCIAL AVE | Owned by City - | RS-2 | 10 SOUTH DEERING | Unverified | - | - |
| 26-05-101-040-0000 | 3314 E 88TH ST | Owned by City - | RS-2 | 10 SOUTH CHICAGO | Partially Verified | - | - |
| 26-06-223-012-0000 | 9031 S EXCHANGE AVE | Owned by City - | RT-4 | 10 SOUTH CHICAGO | Unverified | - | - |
| 26-06-412-029-0000 | 3132 E 93RD ST | Owned by City - | M1-2 | 10 SOUTH CHICAGO | Partially Verified | - | - |
| 21-32-205-009-0000 | 8423 S BURLEY AVE 9516 S AVENUE N | Owned by City - | RT-4 PMD 6 | 10 SOUTH CHICAGO | Partially Verified Unverified | - | - |
| 26-05-306-009-0000 21-32-205-032-0000 | 8424 S BUFFALO AVE | Owned by City - Owned by City - | RT-4 | 10 EAST SIDE 10 SOUTH CHICAGO | Unverified | - | - |
| 26-05-102-007-0000 | 8817 S BURLEY AVE | Owned by City - | RT-4 | 10 SOUTH CHICAGO | Unverified | _ | - |
| 26-31-211-023-0000 | 13153 S BURLEY AVE | Owned by City - | RS-3 | 10 HEGEWISCH | Unverified | - | _ |
| 26-18-211-019-0000 | 10847 S BURLEY AVE | Owned by City - | M1-2 | 10 EAST SIDE | Unverified | _ | _ |
| 26-06-411-017-0000 | 9218 S BALTIMORE AVE | Owned by City - | M1-2 | 10 SOUTH CHICAGO | Partially Verified | - | _ |
| 21-32-205-001-0000 | 8401 S BURLEY AVE | Owned by City - | RT-4 | 10 SOUTH CHICAGO | Unverified | - | _ |
| 21-31-427-026-0000 | 8624 S BALTIMORE AVE | Owned by City - | RS-3 | 10 SOUTH CHICAGO | Unverified | - | - |
| 26-06-411-033-0000 | 3056 E 93RD ST | Owned by City - | M1-2 | 10 SOUTH CHICAGO | Partially Verified | = | - |
| 26-06-210-012-0000 | 8833 S COMMERCIAL AVE | Owned by City - | B1-2 | 10 SOUTH CHICAGO | Unverified | - | - |
| 26-06-412-028-0000 | 3128 E 93RD ST | Owned by City - | M1-2 | 10 SOUTH CHICAGO | Partially Verified | - | - |
| 26-06-218-020-0000 | 8953 S HOUSTON AVE | Owned by City - | RT-4 | 10 SOUTH CHICAGO | Partially Verified | - | - |
| 26-06-210-027-0000 | 8812 S HOUSTON AVE | Owned by City - | RS-3 | 10 SOUTH CHICAGO | Unverified | - | - |
| 26-18-211-022-0000 | 10855 S BURLEY AVE | Owned by City - | M1-2 | 10 EAST SIDE | Unverified | - | - |
| 26-18-211-024-0000 | 10859 S BURLEY AVE | Owned by City - | M1-2 | 10 EAST SIDE | Unverified | - | - |
| 26-18-211-013-0000 | 10831 S BURLEY AVE | Owned by City - | M1-2 | 10 EAST SIDE | Unverified | - | - |
| 26-05-101-033-0000 26-06-412-027-0000 | 8740 S MACKINAW AVE 3126 E 93RD ST | Owned by City - | RS-2 M1-2 | 10 SOUTH CHICAGO 10 SOUTH CHICAGO | Partially Verified | - | - |
| 26-05-116-034-0000 | 9316 S HARBOR AVE | Owned by City - Owned by City - | RS-2 | 10 SOUTH CHICAGO | Partially Verified Partially Verified | _ | - |
| 26-30-305-039-0000 | 12602 S EXCHANGE AVE | Owned by City - | PMD 6 | 10 SOUTH DEERING | Unverified | _ | |
| 21-31-412-001-0000 | 8418 S BALTIMORE AVE | Owned by City - | RS-3 | 10 SOUTH CHICAGO | Unverified | _ | _ |
| 26-31-410-023-0000 | 13542 S BRANDON AVE | Owned by City - | PMD 6 | 10 HEGEWISCH | Partially Verified | - | _ |
| 26-05-106-007-0000 | 8921 S MACKINAW AVE | Owned by City - | RS-2 | 10 SOUTH CHICAGO | Partially Verified | - | _ |
| 26-31-116-017-0000 | 13336 S COMMERCIAL AVE | Owned by City - | C1-1 | 10 HEGEWISCH | Unverified | - | - |
| 21-32-200-045-0000 | 8356 S BURLEY AVE | Owned by City - | RT-4 | 10 SOUTH CHICAGO | Unverified | - | - |
| 26-31-100-007-0000 | 13000 S TORRENCE AVE | Owned by City - | M2-2 | 10 HEGEWISCH | Unverified | - | - |
| 26-06-412-026-0000 | 3124 E 93RD ST | Owned by City - | M1-2 | 10 SOUTH CHICAGO | Partially Verified | - | - |
| 21-31-411-006-0000 | 8413 S ESCANABA AVE | | | | | | _ |
| | | Owned by City - | RS-3 | 10 SOUTH CHICAGO | Unverified | - | |
| 26-05-105-034-0000 | 8926 S MACKINAW AVE | Owned by City - | RS-2 | 10 SOUTH CHICAGO | Unverified | - - | - |
| 26-05-105-034-0000 26-06-422-002-0000 | 8926 S MACKINAW AVE 2917 E 94TH ST | Owned by City - Owned by City - | RS-2 M1-2 | 10 SOUTH CHICAGO 10 CALUMET HEIGHTS | Unverified Unverified | - | - |
| 26-05-105-034-0000 26-06-422-002-0000 26-18-205-032-0000 | 8926 S MACKINAW AVE 2917 E 94TH ST 10716 S BUFFALO AVE | Owned by City - Owned by City - Owned by City - | RS-2 M1-2 RS-2 | 10 SOUTH CHICAGO 10 CALUMET HEIGHTS 10 EAST SIDE | Unverified Unverified Partially Verified | - | - |
| 26-05-105-034-0000 26-06-422-002-0000 26-18-205-032-0000 26-05-106-010-0000 | 8926 S MACKINAW AVE 2917 E 94TH ST 10716 S BUFFALO AVE 8927 S MACKINAW AVE | Owned by City - Owned by City - Owned by City - Owned by City - | RS-2 M1-2 RS-2 RS-2 | 10 SOUTH CHICAGO 10 CALUMET HEIGHTS 10 EAST SIDE 10 SOUTH CHICAGO | Unverified Unverified Partially Verified Partially Verified | | - |
| 26-05-105-034-0000 26-06-422-002-0000 26-18-205-032-0000 26-05-106-010-0000 26-30-306-021-0000 | 8926 S MACKINAW AVE 2917 E 94TH ST 10716 S BUFFALO AVE 8927 S MACKINAW AVE 2942 E 127TH ST | Owned by City - | RS-2 M1-2 RS-2 RS-2 RS-2 | 10 SOUTH CHICAGO 10 CALUMET HEIGHTS 10 EAST SIDE 10 SOUTH CHICAGO 10 SOUTH DEERING | Unverified Unverified Partially Verified Partially Verified Unverified | | |
| 26-05-105-034-0000 26-06-422-002-0000 26-18-205-032-0000 26-05-106-010-0000 26-30-306-021-0000 26-05-103-025-0000 | 8926 S MACKINAW AVE 2917 E 94TH ST 10716 S BUFFALO AVE 8927 S MACKINAW AVE 2942 E 127TH ST 8804 S MACKINAW AVE | Owned by City - | RS-2 M1-2 RS-2 RS-2 RS-2 RS-2 | 10 SOUTH CHICAGO 10 CALUMET HEIGHTS 10 EAST SIDE 10 SOUTH CHICAGO 10 SOUTH DEERING 10 SOUTH CHICAGO | Unverified Unverified Partially Verified Partially Verified Unverified Unverified | - - - - - - | |
| 26-05-105-034-0000 26-06-422-002-0000 26-18-205-032-0000 26-05-106-010-0000 26-30-306-021-0000 | 8926 S MACKINAW AVE 2917 E 94TH ST 10716 S BUFFALO AVE 8927 S MACKINAW AVE 2942 E 127TH ST | Owned by City - | RS-2 M1-2 RS-2 RS-2 RS-2 | 10 SOUTH CHICAGO 10 CALUMET HEIGHTS 10 EAST SIDE 10 SOUTH CHICAGO 10 SOUTH DEERING | Unverified Unverified Partially Verified Partially Verified Unverified | | |
| 26-05-105-034-0000 26-06-422-002-0000 26-18-205-032-0000 26-05-106-010-0000 26-30-306-021-0000 26-05-103-025-0000 25-13-205-025-0000 | 8926 S MACKINAW AVE 2917 E 94TH ST 10716 S BUFFALO AVE 8927 S MACKINAW AVE 2942 E 127TH ST 8804 S MACKINAW AVE 10706 S TORRENCE AVE | Owned by City - | RS-2 M1-2 RS-2 RS-2 RS-2 RS-2 C1-1 | 10 SOUTH CHICAGO 10 CALUMET HEIGHTS 10 EAST SIDE 10 SOUTH CHICAGO 10 SOUTH DEERING 10 SOUTH CHICAGO 10 SOUTH DEERING | Unverified Unverified Partially Verified Partially Verified Unverified Unverified Unverified Unverified | | |
| 26-05-105-034-0000 26-06-422-002-0000 26-18-205-032-0000 26-05-106-010-0000 26-03-306-021-0000 26-05-103-025-0000 25-13-206-026-0000 26-06-413-033-0000 | 8926 S MACKINAW AVE 2917 E 94TH ST 10716 S BUFFALO AVE 8927 S MACKINAW AVE 2942 E 127TH ST 8804 S MACKINAW AVE 10706 S TORRENCE AVE 3214 E 93RD ST | Owned by City - | RS-2 M1-2 RS-2 RS-2 RS-2 RS-2 C1-1 B2-2 | 10 SOUTH CHICAGO 10 CALUMET HEIGHTS 10 EAST SIDE 10 SOUTH CHICAGO 10 SOUTH CHICAGO 10 SOUTH CHICAGO 10 SOUTH DEERING 10 SOUTH CHICAGO 10 SOUTH CHICAGO | Unverified Unverified Partially Verified Partially Verified Unverified Unverified Unverified Unverified Partially Verified | | |
| 26-05-105-034-0000 26-06-422-002-0000 26-18-205-032-0000 26-05-106-010-0000 26-03-306-021-0000 26-03-103-025-0000 25-13-206-026-0000 26-06-413-033-0000 26-05-103-032-0000 | 8926 S MACKINAW AVE 2917 E 94TH ST 10716 S BUFFALO AVE 8927 S MACKINAW AVE 2942 E 127TH ST 8804 S MACKINAW AVE 10706 S TORRENCE AVE 3214 E 93RD ST 8826 S MACKINAW AVE 8615 S BALTIMORE AVE 8458 S BUFFALO AVE | Owned by City | RS-2 M1-2 RS-2 RS-2 RS-2 C1-1 B2-2 RS-2 RS-3 RT-4 | 10 SOUTH CHICAGO 10 CALUMET HEIGHTS 10 EAST SIDE 10 SOUTH CHICAGO 10 SOUTH DEERING 10 SOUTH CHICAGO 10 SOUTH DEERING 10 SOUTH DEERING 10 SOUTH CHICAGO 10 SOUTH CHICAGO 10 SOUTH CHICAGO | Unverified Unverified Partially Verified Partially Verified Unverified | | |
| 26-05-105-034-0000 26-06-422-002-0000 26-08-205-032-0000 26-05-106-010-0000 26-30-306-021-0000 25-31-206-026-0000 25-31-206-026-0000 26-06-413-033-0000 26-05-103-032-0000 21-31-428-006-0000 21-32-05-05-0000 21-32-05-05-00000 21-32-05-05-00000 | 8926 S MACKINAW AVE 2917 E 94TH ST 10716 S BUFFALO AVE 8927 S MACKINAW AVE 2942 E 127TH ST 8804 S MACKINAW AVE 10706 S TORRENCE AVE 3214 E 93RD ST 8826 S MACKINAW AVE 8615 S BALTIMORE AVE 8458 S BUFFALO AVE 8817 S HOUSTON AVE | Owned by City | RS-2 M1-2 RS-2 RS-2 RS-2 C1-1 B2-2 RS-2 RS-2 RS-3 RT-4 | 10 SOUTH CHICAGO 10 CALUMET HEIGHTS 10 EAST SIDE 10 SOUTH CHICAGO | Unverified Unverified Partially Verified Partially Verified Unverified Unverified Unverified Partially Verified Unverified Unverified Unverified Unverified Unverified Unverified Unverified Unverified | | |
| 26-05-105-034-0000 26-06-422-002-0000 26-18-205-032-0000 26-05-106-010-0000 26-30-306-021-0000 25-13-206-026-0000 25-13-206-026-0000 25-05-103-032-0000 21-31-428-006-0000 21-31-428-006-0000 21-32-205-045-00000 26-06-211-007-00000 26-30-400-031-0000 | 8926 S MACKINAW AVE 2917 E 94TH ST 10716 S BUFFALO AVE 8927 S MACKINAW AVE 2942 E 127TH ST 8804 S MACKINAW AVE 10706 S TORRENCE AVE 3214 E 93RD ST 8826 S MACKINAW AVE 8615 S BALTIMORE AVE 8458 S BUFFALO AVE 8458 S BUFFALO AVE 8417 S HOUSTON AVE 3028 E 127TH ST | Owned by City | RS-2 M1-2 RS-2 RS-2 RS-2 RS-2 C1-1 B2-2 RS-2 RS-3 RT-4 RS-3 RS-2 | 10 SOUTH CHICAGO 10 CALUMET HEIGHTS 10 EAST SIDE 10 SOUTH CHICAGO 10 SOUTH DEERING 10 SOUTH CHICAGO | Unverified Unverified Partially Verified Partially Verified Unverified Unverified Unverified Unverified Unverified Unverified Unverified Unverified Unverified Partially Verified Partially Verified | | |
| 26-05-105-034-0000 26-06-422-002-0000 26-18-205-932-0000 26-05-106-010-0000 26-30-306-021-0000 26-05-103-025-0000 25-13-206-026-0000 26-06-413-033-0000 26-05-103-032-0000 21-31-248-006-0000 21-32-205-045-0000 26-06-211-007-00000 26-30-400-031-00000 26-06-216-038-00000 | 8926 S MACKINAW AVE 2917 E 94TH ST 10716 S BUFFALO AVE 8927 S MACKINAW AVE 2942 E 127TH ST 8804 S MACKINAW AVE 10706 S TORRENCE AVE 3214 E 93RD ST 8826 S MACKINAW AVE 8615 S BALTIMORE AVE 8458 S BUFFALO AVE 8817 S HOUSTON AVE 3028 E 127TH ST 8952 S COMMERCIAL AVE | Owned by City | RS-2 M1-2 RS-2 RS-2 RS-2 RS-2 C1-1 B2-2 RS-2 RS-3 RT-4 RS-3 RS-2 B1-2 | 10 SOUTH CHICAGO 10 CALUMET HEIGHTS 10 EAST SIDE 10 SOUTH CHICAGO 10 SOUTH DEERING 10 SOUTH CHICAGO | Unverified Unverified Partially Verified Partially Verified Unverified | | |
| 26-05-105-034-0000 26-06-422-002-0000 26-18-205-032-0000 26-05-106-010-0000 26-30-306-021-0000 25-31-206-025-0000 25-31-206-026-0000 26-06-413-033-0000 26-05-103-032-0000 21-31-428-006-0000 21-31-428-006-0000 26-30-400-031-0000 26-30-400-031-0000 26-06-211-007-0000 26-06-216-038-0000 26-05-103-029-0000 | 8926 S MACKINAW AVE 2917 E 94TH ST 10716 S BUFFALO AVE 8927 S MACKINAW AVE 2942 E 127TH ST 8804 S MACKINAW AVE 10706 S TORRENCE AVE 3214 E 93RD ST 8826 S MACKINAW AVE 8615 S BALTIMORE AVE 8458 S BUFFALO AVE 8817 S HOUSTON AVE 3028 E 127TH ST 9952 S COMMERCIAL AVE 8820 S MACKINAW AVE | Owned by City | RS-2 M1-2 RS-2 RS-2 RS-2 C1-1 B2-2 RS-2 RS-3 RT-4 RS-3 RS-2 B1-2 RS-2 | 10 SOUTH CHICAGO 10 CALUMET HEIGHTS 10 EAST SIDE 10 SOUTH CHICAGO | Unverified Unverified Partially Verified Partially Verified Unverified | | |
| 26-05-105-034-0000 26-06-422-002-0000 26-18-205-032-0000 26-05-106-010-0000 26-30-306-021-0000 25-13-206-026-0000 25-13-206-026-0000 25-03-103-0000 25-03-103-0000 21-31-428-006-0000 21-31-428-006-0000 21-32-205-045-0000 26-06-211-007-0000 26-06-216-038-0000 26-06-216-038-00000 26-05-103-029-0000 26-18-211-011-0000 | 8926 S MACKINAW AVE 2917 E 94TH ST 10716 S BUFFALO AVE 8927 S MACKINAW AVE 2942 E 127TH ST 8804 S MACKINAW AVE 10706 S TORRENCE AVE 3214 E 93RD ST 8826 S MACKINAW AVE 8615 S BALTIMORE AVE 8458 S BUFFALO AVE 8458 S BUFFALO AVE 8317 S HOUSTON AVE 3028 E 127TH ST 8952 S COMMERCIAL AVE 8820 S MACKINAW AVE | Owned by City | RS-2 M1-2 RS-2 RS-2 RS-2 RS-2 C1-1 B2-2 RS-3 RT-4 RS-3 RS-2 B1-2 RS-2 M1-2 | 10 SOUTH CHICAGO 10 CALUMET HEIGHTS 10 EAST SIDE 10 SOUTH CHICAGO 10 SOUTH DEERING 10 SOUTH CHICAGO 10 FAST SIDE | Unverified Unverified Partially Verified Partially Verified Unverified | | |
| 26-05-105-034-0000 26-06-422-002-0000 26-18-205-932-0000 26-05-106-010-0000 26-30-306-021-0000 25-13-206-026-0000 25-13-206-026-0000 25-05-103-032-0000 21-31-248-006-0000 21-32-205-045-0000 26-06-211-007-0000 26-06-216-038-0000 26-05-103-032-0000 21-35-205-045-0000 26-05-1101-0000 26-05-1101-0000 26-05-1101-0000 26-08-117-001-0000 | 8926 S MACKINAW AVE 2917 E 94TH ST 10716 S BUFFALO AVE 8927 S MACKINAW AVE 2942 E 127TH ST 8804 S MACKINAW AVE 10706 S TORRENCE AVE 3214 E 93RD ST 8826 S MACKINAW AVE 8615 S BALTIMORE AVE 8458 S BUFFALO AVE 8817 S HOUSTON AVE 3028 E 127TH ST 8952 S COMMERCIAL AVE 8820 S MACKINAW AVE 100325 S BURLEY AVE 10049 S EWING AVE | Owned by City | RS-2 M1-2 RS-2 RS-2 RS-2 RS-2 C1-1 B2-2 RS-2 RS-3 RT-4 RS-3 RS-2 B1-2 RS-2 M1-2 | 10 SOUTH CHICAGO 10 CALUMET HEIGHTS 10 EAST SIDE 10 SOUTH CHICAGO 10 SOUTH DEERING 10 SOUTH CHICAGO 10 EAST SIDE | Unverified Unverified Partially Verified Partially Verified Unverified | | |
| 26-05-105-034-0000 26-06-422-002-0000 26-18-205-032-0000 26-05-106-010-0000 26-30-306-021-0000 25-31-206-025-0000 25-31-206-026-0000 26-06-413-033-0000 26-06-103-032-0000 21-31-428-006-0000 21-31-428-006-0000 21-32-05-045-0000 26-06-211-007-0000 26-30-400-031-0000 26-06-210-3029-0000 26-18-211-011-0000 26-08-117-001-0000 26-08-117-001-0000 26-08-117-001-0000 26-08-117-001-0000 26-08-117-001-0000 26-08-117-001-0000 | 8926 S MACKINAW AVE 2917 E 94TH ST 10716 S BUFFALO AVE 8927 S MACKINAW AVE 2942 E 127TH ST 8804 S MACKINAW AVE 10706 S TORRENCE AVE 3214 E 93RD ST 8826 S MACKINAW AVE 8615 S BALTIMORE AVE 8815 S BALTIMORE AVE 8817 S HOUSTON AVE 3028 E 127TH ST 9052 S COMMERCIAL AVE 8820 S MACKINAW AVE 10825 S BURLEY AVE 10049 S EWING AVE 8928 S MACKINAW AVE | Owned by City | RS-2 M1-2 RS-2 RS-2 RS-2 RS-2 RS-2 RS-3 RT-4 RS-3 RS-3 RS-2 RS-2 RS-2 RS-2 RS-2 RS-2 RS-2 RS-2 | 10 SOUTH CHICAGO 10 CALUMET HEIGHTS 10 EAST SIDE 10 SOUTH CHICAGO 10 SOUTH DEERING 10 SOUTH CHICAGO 10 FAST SIDE 10 EAST SIDE 10 SOUTH CHICAGO | Unverified Unverified Partially Verified Partially Verified Unverified | | |
| 26-05-105-034-0000 26-06-422-002-0000 26-18-205-932-0000 26-05-106-010-0000 26-30-306-021-0000 25-13-206-026-0000 25-13-206-026-0000 25-05-103-032-0000 21-31-248-006-0000 21-32-205-045-0000 26-06-211-007-0000 26-06-216-038-0000 26-05-103-032-0000 21-35-205-045-0000 26-05-1101-0000 26-05-1101-0000 26-05-1101-0000 26-08-117-001-0000 | 8926 S MACKINAW AVE 2917 E 94TH ST 10716 S BUFFALO AVE 8927 S MACKINAW AVE 2942 E 127TH ST 8804 S MACKINAW AVE 10706 S TORRENCE AVE 3214 E 93RD ST 8826 S MACKINAW AVE 8615 S BALTIMORE AVE 8458 S BUFFALO AVE 8817 S HOUSTON AVE 3028 E 127TH ST 8952 S COMMERCIAL AVE 8820 S MACKINAW AVE 100325 S BURLEY AVE 10049 S EWING AVE | Owned by City | RS-2 M1-2 RS-2 RS-2 RS-2 RS-2 C1-1 B2-2 RS-2 RS-3 RT-4 RS-3 RS-2 B1-2 RS-2 M1-2 | 10 SOUTH CHICAGO 10 CALUMET HEIGHTS 10 EAST SIDE 10 SOUTH CHICAGO 10 SOUTH DEERING 10 SOUTH CHICAGO 10 EAST SIDE | Unverified Unverified Partially Verified Partially Verified Unverified | | |
| 26-05-105-034-0000 26-06-422-002-0000 26-18-205-032-0000 26-05-106-010-0000 26-30-306-021-0000 25-13-206-026-0000 25-13-206-026-0000 25-13-206-026-0000 21-31-428-006-0000 21-31-428-006-0000 21-31-205-045-0000 26-05-110-107-0000 26-05-110-107-0000 26-05-110-10000 26-05-110-10000 26-05-110-10000 26-05-110-10000 26-05-110-10000 26-05-1105-035-0000 26-05-115-035-0000 | 8926 S MACKINAW AVE 2917 E 94TH ST 10716 S BUFFALO AVE 8927 S MACKINAW AVE 2942 E 127TH ST 8804 S MACKINAW AVE 10706 S TORRENCE AVE 3214 E 93RD ST 8826 S MACKINAW AVE 8615 S BALTIMORE AVE 8438 S BUFFALO AVE 8438 S BUFFALO AVE 8438 S EUFFALO AVE 8438 S EUFFALO AVE 8817 S HOUSTON AVE 3028 E 127TH ST 8952 S COMMERCIAL AVE 8820 S MACKINAW AVE 10825 S BURLEY AVE 10049 S EWING AVE 10112 S COMMERCIAL AVE | Owned by City | RS-2 M1-2 RS-2 RS-2 RS-2 RS-2 C1-1 B2-2 RS-3 RS-3 RS-3 RS-3 RS-2 B1-2 M1-2 M1-1 RS-2 | 10 SOUTH CHICAGO 10 CALUMET HEIGHTS 10 EAST SIDE 10 SOUTH CHICAGO 10 SOUTH DEERING 10 SOUTH CHICAGO | Unverified Unverified Partially Verified Partially Verified Unverified | | |
| 26-05-105-034-0000 26-06-422-002-0000 26-18-205-032-0000 26-05-106-010-0000 26-30-306-021-0000 25-03-306-021-0000 25-13-206-026-0000 25-06-413-033-0000 25-05-103-032-0000 21-31-428-006-0000 21-31-2205-045-0000 26-06-211-007-0000 26-06-216-038-0000 26-06-216-038-0000 26-08-117-001-0000 26-08-117-001-0000 26-08-117-001-0000 26-08-117-001-0000 26-07-164-005-0000 21-31-412-004-0000 26-06-210-026-0000 26-05-100-020-0000 | 8926 S MACKINAW AVE 2917 E 94TH ST 10716 S BUFFALO AVE 8927 S MACKINAW AVE 2942 E 127TH ST 8804 S MACKINAW AVE 10706 S TORRENCE AVE 3214 E 93RD ST 8826 S MACKINAW AVE 8615 S BALTIMORE AVE 8438 S BUFFALO AVE 8438 S BUFFALO AVE 8438 S BUFFALO AVE 8438 S EUFFALO AVE 8427 S HOUSTON AVE 10825 S COMMERCIAL AVE 8820 S MACKINAW AVE 10825 S BURLEY AVE 10049 S EWING AVE 10112 S COMMERCIAL AVE 8426 S BALTIMORE AVE 8426 S BALTIMORE AVE 8426 S BALTIMORE AVE 8426 S BALTIMORE AVE 84310 S HOUSTON AVE 8755 S BURLEY AVE | Owned by City | RS-2 M1-2 RS-2 RS-2 RS-2 RS-2 C1-1 B2-2 RS-3 RS-3 RS-3 RS-2 B1-2 M1-2 M1-1 RS-2 RS-2 RS-2 RS-2 RS-2 RS-2 RS-2 RS-2 | 10 SOUTH CHICAGO 10 CALUMET HEIGHTS 10 EAST SIDE 10 SOUTH CHICAGO 10 SOUTH DEERING 10 SOUTH CHICAGO | Unverified Unverified Partially Verified Partially Verified Unverified | | |
| 26-05-105-034-0000 26-06-422-002-0000 26-05-106-010-0000 26-05-106-010-0000 26-30-306-021-0000 25-31-206-026-0000 25-13-206-026-0000 25-13-206-026-0000 26-06-413-033-0000 26-05-103-032-0000 21-31-428-006-0000 21-31-428-006-0000 26-06-211-007-0000 26-06-211-007-0000 26-05-103-029-0000 26-103-029-0000 26-05-105-035-00000 26-05-105-035-00000 26-05-105-035-00000 26-05-105-035-00000 26-05-105-035-00000 26-05-100-020-00000 21-31-412-004-00000 26-05-100-020-0000000000000000000000000000 | 8926 S MACKINAW AVE 2917 E 94TH ST 10716 S BUFFALO AVE 8927 S MACKINAW AVE 2942 E 127TH ST 8804 S MACKINAW AVE 10706 S TORRENCE AVE 3214 E 93RD ST 8826 S MACKINAW AVE 8615 S BALTIMORE AVE 8458 S BUFFALO AVE 8817 S HOUSTON AVE 3028 E 127TH ST 8925 S COMMERCIAL AVE 8820 S MACKINAW AVE 10825 S BURLEY AVE 10049 S EWING AVE 8928 S MACKINAW AVE 10112 S COMMERCIAL AVE 8810 S HOUSTON AVE 8928 S HACKINAW AVE 10112 S COMMERCIAL AVE 8810 S HOUSTON AVE | Owned by City | RS-2 M1-2 RS-2 RS-2 RS-2 RS-2 C1-1 RS-2 RS-2 RS-3 RS-2 RS-3 RS-2 RS-2 RS-2 RS-2 RS-2 RS-2 RS-2 RS-2 | 10 SOUTH CHICAGO 10 CALUMET HEIGHTS 10 EAST SIDE 10 SOUTH CHICAGO 10 EAST SIDE 10 SOUTH CHICAGO | Unverified Unverified Partially Verified Partially Verified Unverified | | |
| 26-05-105-034-0000 26-06-422-002-0000 26-18-205-032-0000 26-05-106-010-0000 26-30-306-021-0000 25-31-3206-025-0000 25-13-206-025-0000 25-13-206-026-0000 21-31-428-006-0000 21-31-428-006-0000 26-31-007-0000 26-30-400-031-0000 26-06-211-007-0000 26-08-110-0000 26-08-110-0000 26-08-110-0000 26-08-110-0000 26-08-110-0000 26-08-110-0000 26-08-110-0000 26-08-110-0000 26-08-110-0000 26-08-100-0000 21-31-412-004-0000 26-08-100-020-0000 26-08-100-020-0000 26-08-100-020-0000 26-08-100-020-0000 | 8926 S MACKINAW AVE 2917 E 94TH ST 10716 S BUFFALO AVE 8927 S MACKINAW AVE 2942 E 127TH ST 8804 S MACKINAW AVE 10706 S TORRENCE AVE 3214 E 93RD ST 8226 S MACKINAW AVE 8615 S BALTIMORE AVE 8458 S BUFFALO AVE 8417 S HOUSTON AVE 8028 E 127TH ST 8952 S COMMERCIAL AVE 8820 S MACKINAW AVE 10825 S BURLEY AVE 10049 S EWING AVE 8928 S MACKINAW AVE 10112 S COMMERCIAL AVE 8828 S BALTIMORE AVE 8928 S MACKINAW AVE 10112 S COMMERCIAL AVE 88210 S HOUSTON AVE 8928 S MACKINAW AVE 10112 S COMMERCIAL AVE 8826 S BALTIMORE AVE 8810 S HOUSTON AVE 8755 S BURLEY AVE 8630 S BALTIMORE AVE 8830 S BALTIMORE AVE | Owned by City | RS-2 M1-2 RS-2 RS-2 RS-2 RS-2 RS-2 C1-1 B2-2 RS-3 RT-4 RS-3 RS-2 M1-2 M1-2 M1-2 RS-3 RS-2 RS-2 RS-3 RS-2 RS-2 RS-2 RS-3 RS-2 RS-2 RS-2 RS-2 RS-2 RS-2 RS-3 RS-2 RS-2 RS-2 RS-3 RS-2 RS-2 RS-3 RS-2 RS-3 RS-2 RS-3 RS-2 RS-3 RS-2 RS-3 RS-2 RS-3 RS-2 RS-3 RS-2 RS-3 RS-2 RS-3 RS-2 RS-3 RS-2 RS-3 RS-2 RS-3 RS-2 RS-3 RS-2 RS-3 RS-2 RS-3 RS-2 RS-3 RS-2 RS-3 RS-2 RS-3 RS-2 RS-3 RS-2 RS-3 RS-2 RS-3 RS-2 RS-3 RS-2 RS-3 RS-2 RS-3 RS-3 RS-3 RS-3 RS-3 RS-3 RS-3 RS-3 | 10 SOUTH CHICAGO 10 CALUMET HEIGHTS 10 EAST SIDE 10 SOUTH CHICAGO 10 SOUTH DEERING 10 SOUTH CHICAGO | Unverified Unverified Partially Verified Partially Verified Unverified Dartially Verified Partially Verified | | |
| 26-05-105-034-0000 26-06-422-002-0000 26-18-205-032-0000 26-05-106-010-0000 26-30-306-021-0000 25-13-206-026-0000 25-13-206-026-0000 25-13-206-026-0000 25-06-213-032-0000 21-31-428-006-0000 21-31-228-045-0000 26-06-211-007-0000 26-06-216-038-0000 26-06-216-038-0000 26-08-117-001-0000 26-08-117-001-0000 26-08-117-001-0000 26-08-117-001-0000 21-31-412-004-0000 21-31-412-004-0000 21-31-412-004-0000 21-31-412-004-0000 21-31-412-004-0000 21-31-412-004-0000 21-31-412-004-0000 21-31-412-004-0000 21-31-412-004-0000 21-31-412-004-0000 21-31-412-004-0000 21-31-412-004-0000 21-31-412-004-0000 21-31-412-103-030-0000 21-31-412-103-030-0000 | 8926 S MACKINAW AVE 2917 E 94TH ST 10716 S BUFFALO AVE 8927 S MACKINAW AVE 2942 E 127TH ST 8804 S MACKINAW AVE 10706 S TORRENCE AVE 3214 E 93RD ST 8826 S MACKINAW AVE 8615 S BALTIMORE AVE 8438 S BUFFALO AVE 8438 S BUFFALO AVE 8438 S BUFFALO AVE 8438 S BUFFALO AVE 8427 S HOUSTON AVE 10825 S COMMERCIAL AVE 8820 S MACKINAW AVE 10825 S BURLEY AVE 10049 S EWING AVE 10112 S COMMERCIAL AVE 8426 S BALTIMORE AVE 8426 S BALTIMORE AVE 8430 S HOUSTON AVE 8426 S BALTIMORE AVE 8430 S BUFFALO AVE 8 | Owned by City | RS-2 M1-2 RS-2 RS-2 RS-2 RS-2 C1-1 B2-2 RS-3 RS-3 RS-4 BS-2 M1-2 M1-1 RS-2 RS-2 RS-3 RS-2 RS-3 RS-4 RS-2 RS-3 RS-2 RS-2 RS-3 RS-2 RS-2 RS-2 RS-2 RS-2 RS-2 RS-2 RS-2 | 10 SOUTH CHICAGO 10 CALUMET HEIGHTS 10 EAST SIDE 10 SOUTH CHICAGO 10 SOUTH DEERING 10 SOUTH CHICAGO | Unverified Unverified Partially Verified Partially Verified Unverified Partially Verified Unverified Unverified | | |
| 26-05-105-034-0000 26-06-422-002-0000 26-05-106-010-0000 26-05-106-010-0000 26-05-106-010-0000 25-103-025-0000 25-103-025-0000 25-13-206-026-0000 26-06-13-033-0000 26-05-103-032-0000 21-31-428-006-0000 21-31-428-006-0000 26-06-211-007-0000 26-06-211-007-0000 26-05-103-029-0000 26-105-103-029-0000 26-105-013-029-0000 26-05-105-035-0000 26-05-105-035-0000 26-05-100-020-0000 21-31-412-004-0000 26-05-100-020-0000 26-05-100-020-0000 26-05-100-020-0000 26-05-106-009-00000 26-05-106-009-00000 26-05-108-00000000000000000000000000000000 | 8926 S MACKINAW AVE 2917 E 94TH ST 10716 S BUFFALO AVE 8927 S MACKINAW AVE 2942 E 127TH ST 8804 S MACKINAW AVE 10706 S TORRENCE AVE 3214 E 93RD ST 8826 S MACKINAW AVE 8615 S BALTIMORE AVE 8458 S BUFFALO AVE 8817 S HOUSTON AVE 3028 E 127TH ST 8925 S COMMERCIAL AVE 8820 S MACKINAW AVE 10825 S BURLEY AVE 10049 S EWING AVE 8928 S MACKINAW AVE 81015 S HOUSTON AVE 8928 S MACKINAW AVE 8928 S MACKINAW AVE 8928 S MACKINAW AVE 8930 S BALTIMORE AVE 8810 S HOUSTON AVE 88755 S BURLEY AVE 88630 S BALTIMORE AVE 8925 S MACKINAW AVE | Owned by City | RS-2 M1-2 RS-2 RS-2 RS-2 RS-2 C1-1 B2-2 RS-3 RS-2 RS-3 RS-2 RS-2 RS-2 RS-2 RS-2 RS-2 RS-3 RS-2 RS-3 RS-2 RS-3 RS-2 RS-3 RS-2 RS-3 RS-2 RS-3 RS-2 RS-3 RS-2 RS-3 RS-2 RS-3 RS-2 RS-3 RS-2 RS-3 RS-2 RS-3 RS-2 RS-3 RS-2 RS-3 RS-2 RS-3 RS-2 RS-3 RS-2 RS-3 RS-2 RS-3 RS-3 RS-2 RS-3 RS-3 RS-3 RS-2 RS-3 RS-3 RS-2 RS-3 RS-3 RS-3 RS-3 RS-3 RS-3 RS-3 RS-3 | 10 SOUTH CHICAGO 10 CALUMET HEIGHTS 10 EAST SIDE 10 SOUTH CHICAGO 10 EAST SIDE 10 EAST SIDE 10 SOUTH CHICAGO | Unverified Unverified Partially Verified Partially Verified Unverified | | |
| 26-05-105-034-0000 26-06-422-002-0000 26-18-205-032-0000 26-05-106-010-0000 26-30-306-021-0000 25-31-3206-025-0000 25-13-206-025-0000 25-13-206-026-0000 21-31-428-006-0000 21-31-428-006-0000 21-31-428-006-0000 26-05-101-007-0000 26-30-400-031-0000 26-06-211-007-0000 26-08-110-007-0000 26-08-110-007-0000 26-08-117-001-0000 26-08-117-001-0000 26-05-105-035-0000 26-05-100-0000 21-31-412-004-0000 26-05-100-020-0000 26-05-100-020-0000 26-05-100-020-0000 26-05-103-030-00000 26-05-103-030-00000 26-05-103-030-00000 26-05-103-030-00000 26-05-103-030-00000 26-05-103-030-00000 26-05-103-030-00000 26-05-103-030-00000 26-05-103-030-00000 26-05-103-030-00000 26-05-103-030-00000 26-05-103-030-00000 26-05-103-030-00000 26-05-103-030-00000 26-05-103-030-00000 26-05-103-030-00000 26-05-103-030-00000 | 8926 S MACKINAW AVE 2917 E 94TH ST 10716 S BUFFALO AVE 8927 S MACKINAW AVE 2942 E 127TH ST 8804 S MACKINAW AVE 10706 S TORRENCE AVE 3214 E 93RD ST 8226 S MACKINAW AVE 8615 S BALTIMORE AVE 8415 S BALTIMORE AVE 8458 S BUFFALO AVE 8458 S BUFFALO AVE 8458 S BUFFALO AVE 8458 S BUFFALO AVE 8450 S MACKINAW AVE 10328 S LIZTH ST 10049 S EWING AVE 8928 S MACKINAW AVE 10112 S COMMERCIAL AVE 8426 S BALTIMORE AVE 8426 S BALTIMORE AVE 84310 S HOUSTON AVE 85310 S BURLEY AVE 85310 S BURLEY AVE 8532 S BURLEY AVE 85310 S BURLEY AVE 8532 S BALTIMORE AVE 85310 S BALTIMORE AVE 8532 S MACKINAW AVE 8531 S BURLEY AVE | Owned by City | RS-2 M1-2 RS-2 RS-2 RS-2 RS-2 RS-2 RS-3 RT-4 RS-3 RS-2 M1-2 M1-2 M1-1 RS-2 RS-2 RS-2 RS-2 RS-2 RS-2 RS-2 RS-2 | 10 SOUTH CHICAGO 10 CALUMET HEIGHTS 10 EAST SIDE 10 SOUTH CHICAGO | Unverified Unverified Partially Verified Partially Verified Unverified | | |
| 26-05-105-034-0000 26-06-422-002-0000 26-18-205-032-0000 26-05-106-010-0000 26-30-306-021-0000 25-03-306-021-0000 25-13-206-026-0000 25-13-206-026-0000 25-06-13-032-0000 21-31-428-006-0000 21-31-2295-045-0000 26-06-211-007-0000 26-06-216-038-0000 26-06-216-038-0000 26-08-117-001-0000 26-08-117-001-0000 26-08-117-001-0000 26-08-117-001-0000 21-31-412-004-0000 21-31-412-004-0000 21-31-412-004-0000 21-31-412-004-0000 21-31-412-009-0000 21-31-412-009-0000 21-31-412-009-0000 21-31-412-009-0000 21-31-412-009-0000 21-31-412-009-0000 21-31-412-009-0000 21-31-412-009-0000 21-31-412-009-0000 21-31-412-009-0000 21-31-412-009-0000 21-31-412-009-0000 21-31-412-009-0000 21-31-412-009-0000 21-31-412-009-0000 | 8926 S MACKINAW AVE 2917 E 94TH ST 10716 S BUFFALO AVE 8927 S MACKINAW AVE 2942 E 127TH ST 8804 S MACKINAW AVE 10706 S TORRENCE AVE 3214 E 93RD ST 8826 S MACKINAW AVE 8615 S BALTIMORE AVE 8458 S BUFFALO AVE 8458 S BUFFALO AVE 8458 S BUFFALO AVE 8458 S BUFFALO AVE 8425 S BULEY AVE 10825 S COMMERCIAL AVE 8820 S MACKINAW AVE 10825 S BURLEY AVE 10112 S COMMERCIAL AVE 8426 S BALTIMORE AVE 8426 S BALTIMORE AVE 8426 S BALTIMORE AVE 8426 S BALTIMORE AVE 8430 S HOLDSTON AVE 8530 S BALTIMORE AVE 8530 S BALTIMORE AVE 8530 S BALTIMORE AVE 8532 S MACKINAW AVE 8630 S BALTIMORE AVE 8522 S MACKINAW AVE 8631 S HOLDSTON AVE 8632 S BALTIMORE AVE 8632 S BALTIMORE AVE 8632 S BALTIMORE AVE 8632 S MACKINAW AVE 86310 S HOLDSKINAW AVE 86310 S HOLDSKINAW AVE 8632 S MACKINAW AVE 86310 S BURLEY AVE | Owned by City | RS-2 M1-2 RS-2 RS-2 RS-2 RS-2 C1-1 B2-2 RS-3 RS-3 RS-3 RS-2 B1-2 M1-2 M1-1 RS-2 RS-3 RS-2 RS-3 RS-2 RS-3 RS-2 RS-3 RS-2 RS-2 RS-3 RS-2 RS-2 RS-3 RS-2 RS-2 RS-2 RS-2 RS-2 RS-2 RS-2 RS-2 | 10 SOUTH CHICAGO 10 CALUMET HEIGHTS 10 EAST SIDE 10 SOUTH CHICAGO 10 SOUTH DEERING 10 SOUTH CHICAGO | Unverified Unverified Partially Verified Partially Verified Unverified | | |
| 26-05-105-034-0000 26-06-422-002-0000 26-08-205-032-0000 26-05-106-010-0000 26-30-306-021-0000 25-30-306-021-0000 25-31-206-026-0000 26-06-413-033-0000 26-06-413-033-0000 21-31-428-006-0000 21-31-428-006-0000 21-31-428-006-0000 26-06-211-007-0000 26-06-211-007-0000 26-06-210-0000 26-05-103-029-0000 26-18-211-011-0000 26-05-105-035-0000 26-05-100-0000 21-31-412-004-0000 26-05-100-020-0000 26-05-106-020-0000 26-05-106-009-0000 26-05-106-009-0000 26-05-103-030-0000 26-05-103-030-0000 26-05-103-030-0000 26-05-103-030-0000 26-05-103-030-0000 26-05-103-030-0000 26-05-103-030-0000 26-05-103-030-0000 26-05-100-0000 26-05-100-0000 26-05-100-0000 26-05-100-00000 26-05-100-00000 26-05-100-00000 26-05-100-00000 26-05-100-00000000 26-05-100-0000000000000000000000000000000 | 8926 S MACKINAW AVE 2917 E 94TH ST 10716 S BUFFALO AVE 8927 S MACKINAW AVE 2942 E 127TH ST 8804 S MACKINAW AVE 10706 S TORRENCE AVE 3214 E 93RD ST 8826 S MACKINAW AVE 8615 S BALTIMORE AVE 8458 S BUFFALO AVE 8817 S HOUSTON AVE 8028 E 127TH ST 8925 S COMMERCIAL AVE 8820 S MACKINAW AVE 10825 S BURLEY AVE 10049 S EWING AVE 8928 S MACKINAW AVE 8928 S MACKINAW AVE 8928 S MACKINAW AVE 10112 S COMMERCIAL AVE 8810 S HOUSTON AVE 8925 S S WACKINAW AVE 8030 S BALTIMORE AVE 8925 S MACKINAW AVE 8925 S BURLEY AVE 8023 S BURLEY AVE | Owned by City | RS-2 M1-2 RS-2 RS-2 RS-2 RS-2 C1-1 B2-2 RS-3 RS-2 RS-3 RS-2 RS-2 M1-1 RS-2 RS-3 RS-2 RS-3 RS-3 RS-3 RS-3 RS-3 RS-3 RS-3 RS-3 | 10 SOUTH CHICAGO 10 CALUMET HEIGHTS 10 EAST SIDE 10 SOUTH CHICAGO 10 EAST SIDE 10 SOUTH CHICAGO | Unverified Unverified Partially Verified Partially Verified Unverified | | |
| 26-05-105-034-0000 26-06-422-002-0000 26-18-205-032-0000 26-05-106-010-0000 26-30-306-021-0000 25-05-103-025-0000 25-13-206-026-0000 25-13-206-026-0000 25-13-206-026-0000 21-31-428-006-0000 21-31-205-045-0000 26-06-211-007-0000 26-06-211-007-0000 26-06-211-007-0000 26-08-117-001-0000 26-08-117-001-0000 26-05-105-035-0000 26-05-105-035-0000 26-05-100-0000 21-31-412-004-0000 26-05-100-00000 26-05-100-00000 26-05-100-000000 26-05-100-0000000 26-05-100-0000000000000000000000000000000 | 8926 S MACKINAW AVE 2917 E 94TH ST 10716 S BUFFALO AVE 8927 S MACKINAW AVE 2942 E 127TH ST 8804 S MACKINAW AVE 10706 S TORRENCE AVE 3214 E 93RD ST 8826 S MACKINAW AVE 8615 S BALTIMORE AVE 8415 S BOLTFALO AVE 8815 S BUFFALO AVE 8817 S HOUSTON AVE 10825 S BURLEY AVE 10049 S EWING AVE 8928 S MACKINAW AVE 10112 S COMMERCIAL AVE 8828 S BALTIMORE AVE 8928 S MACKINAW AVE 10112 S COMMERCIAL AVE 8821 S HOUSTON AVE 8928 S MACKINAW AVE 10112 S COMMERCIAL AVE 8822 S MACKINAW AVE 8010 S BURLEY AVE 8020 S MACKINAW AVE 8010 E 127TH ST 10845 S BURLEY AVE 8023 S BURLEY AVE 8023 S BURLEY AVE | Owned by City | RS-2 M1-2 RS-2 RS-2 RS-2 RS-2 C1-1 B2-2 RS-3 RS-3 RS-3 RS-2 B1-2 M1-2 M1-1 RS-2 RS-3 RS-2 RS-3 RS-2 RS-3 RS-2 RS-3 RS-2 RS-2 RS-3 RS-2 RS-2 RS-3 RS-2 RS-2 RS-2 RS-2 RS-2 RS-2 RS-2 RS-2 | 10 SOUTH CHICAGO 10 CALUMET HEIGHTS 10 EAST SIDE 10 SOUTH CHICAGO 10 SOUTH | Unverified Unverified Partially Verified Partially Verified Unverified | | |
| 26-05-105-034-0000 26-06-422-002-0000 26-08-205-032-0000 26-05-106-010-0000 26-30-306-021-0000 25-30-306-021-0000 25-31-206-026-0000 26-06-413-033-0000 26-06-413-033-0000 21-31-428-006-0000 21-31-428-006-0000 21-31-428-006-0000 26-06-211-007-0000 26-06-211-007-0000 26-06-210-0000 26-05-103-029-0000 26-18-211-011-0000 26-05-105-035-0000 26-05-100-0000 21-31-412-004-0000 26-05-100-020-0000 26-05-106-020-0000 26-05-106-009-0000 26-05-106-009-0000 26-05-103-030-0000 26-05-103-030-0000 26-05-103-030-0000 26-05-103-030-0000 26-05-103-030-0000 26-05-103-030-0000 26-05-103-030-0000 26-05-103-030-0000 26-05-100-0000 26-05-100-0000 26-05-100-0000 26-05-100-00000 26-05-100-00000 26-05-100-00000 26-05-100-00000 26-05-100-00000000 26-05-100-0000000000000000000000000000000 | 8926 S MACKINAW AVE 2917 E 94TH ST 10716 S BUFFALO AVE 8927 S MACKINAW AVE 2942 E 127TH ST 8804 S MACKINAW AVE 10706 S TORRENCE AVE 3214 E 93RD ST 8826 S MACKINAW AVE 8615 S BALTIMORE AVE 8458 S BUFFALO AVE 8817 S HOUSTON AVE 8028 E 127TH ST 8925 S COMMERCIAL AVE 8820 S MACKINAW AVE 10825 S BURLEY AVE 10049 S EWING AVE 8928 S MACKINAW AVE 8928 S MACKINAW AVE 8928 S MACKINAW AVE 10112 S COMMERCIAL AVE 8810 S HOUSTON AVE 8925 S S WACKINAW AVE 8030 S BALTIMORE AVE 8925 S MACKINAW AVE 8925 S BURLEY AVE 8023 S BURLEY AVE | Owned by City | RS-2 M1-2 RS-2 RS-2 RS-2 RS-2 RS-2 RS-3 RT-4 RS-3 RS-2 B1-2 M1-2 M1-1 RS-2 RS-2 RS-3 RS-2 RS-2 RS-2 RS-2 RS-2 RS-3 RS-2 RS-2 RS-2 RS-2 RS-2 RS-2 RS-2 RS-2 | 10 SOUTH CHICAGO 10 CALUMET HEIGHTS 10 EAST SIDE 10 SOUTH CHICAGO 10 EAST SIDE 10 SOUTH CHICAGO | Unverified Unverified Partially Verified Partially Verified Unverified | | |
| 26-05-105-034-0000 26-06-422-002-0000 26-18-205-032-0000 26-30-106-010-0000 26-30-306-021-0000 25-30-306-021-0000 25-13-206-026-0000 25-13-206-026-0000 25-06-413-032-0000 21-31-428-006-0000 21-31-2205-045-0000 26-06-211-007-0000 26-06-216-038-0000 26-06-216-038-0000 26-08-117-001-0000 26-08-117-001-0000 26-08-117-001-0000 26-08-117-001-0000 26-05-100-06-0000 21-31-412-004-0000 21-31-412-004-0000 21-31-412-1011-0000 26-05-100-06-0000 21-31-1412-1011-0000 26-05-100-06-0000 26-05-100-06-0000 26-05-100-06-0000 26-05-100-06-0000 26-05-100-06-0000 26-05-100-06-0000 26-05-100-06-0000 26-05-100-06-0000 26-05-100-06-0000 26-05-100-06-0000 26-05-100-06-0000 26-05-100-06-0000 26-05-100-06-0000 26-05-100-06-0000 26-05-100-06-0000 26-05-100-06-0000 26-05-100-06-0000 26-05-00-0000 | 8926 S MACKINAW AVE 2917 E 94TH ST 10716 S BUFFALO AVE 8927 S MACKINAW AVE 2942 E 127TH ST 8804 S MACKINAW AVE 10706 S TORRENCE AVE 3214 E 93RD ST 8826 S MACKINAW AVE 8615 S BALTIMORE AVE 8415 S BUFFALO AVE 8415 S BUFFALO AVE 8417 S HOUSTON AVE 10825 S COMMERCIAL AVE 8820 S MACKINAW AVE 10825 S BURLEY AVE 10049 S EWING AVE 10112 S COMMERCIAL AVE 8426 S BALTIMORE AVE 8430 S HOUSTON AVE 8530 S BALTIMORE AVE 8530 S BALTIMORE AVE 8630 S BALTIMORE AVE 8630 S BALTIMORE AVE 8630 S BALTIMORE AVE 8632 S BARCKINAW AVE 8010 E 127TH ST 10845 S BURLEY AVE 8723 S BURLEY AVE 8723 S BURLEY AVE 8723 S BURLEY AVE 8723 S BURLEY AVE | Owned by City | RS-2 M1-2 RS-2 RS-2 RS-2 RS-2 C1-1 B2-2 RS-3 RS-3 RS-3 RS-2 B1-2 M1-2 M1-1 RS-2 RS-3 RS-2 RS-3 RS-2 RS-2 RS-3 RS-2 RS-2 RS-3 RS-2 RS-3 RS-2 RS-2 RS-2 RS-3 RS-2 RS-2 RS-2 RS-2 RS-2 RS-2 RS-2 RS-2 | 10 SOUTH CHICAGO 10 CALUMET HEIGHTS 10 EAST SIDE 10 SOUTH CHICAGO 10 SOUTH DEERING 10 SOUTH CHICAGO | Unverified Partially Verified Partially Verified Unverified | | |
| 26-05-105-034-0000 26-06-422-002-0000 26-08-20-002-0000 26-03-106-010-0000 26-03-306-021-0000 25-03-306-021-0000 25-03-306-021-0000 25-13-206-026-0000 26-06-413-033-0000 26-06-130-032-0000 21-31-428-006-0000 21-31-428-006-0000 26-06-211-007-0000 26-06-211-007-0000 26-06-210-038-0000 26-05-103-029-0000 26-18-211-011-0000 26-05-105-035-0000 26-05-100-0000 21-31-412-004-0000 26-05-100-020-0000 26-05-100-020-0000 26-05-100-0000 26-05-100-0000 26-05-100-0000 26-05-100-00000 26-05-100-00000 26-05-100-00000 26-05-100-00000 26-05-100-000000 26-05-100-0000000000000000000000000000000 | 8926 S MACKINAW AVE 2917 E 94TH ST 10716 S BUFFALO AVE 8927 S MACKINAW AVE 2942 E 127TH ST 8804 S MACKINAW AVE 10706 S TORRENCE AVE 3214 E 93RD ST 8826 S MACKINAW AVE 8615 S BALTIMORE AVE 8458 S BUFFALO AVE 8817 S HOUSTON AVE 3028 E 127TH ST 8952 S COMMERCIAL AVE 8820 S MACKINAW AVE 10825 S BURLEY AVE 10049 S EWING AVE 8928 S MACKINAW AVE 81012 S COMMERCIAL AVE 8820 S MACKINAW AVE 10112 S COMMERCIAL AVE 8826 S BALTIMORE AVE 8810 S HOUSTON AVE 8928 S MACKINAW AVE 10112 S COMMERCIAL AVE 8826 S BALTIMORE AVE 8810 S HOUSTON AVE 8755 S BURLEY AVE 8030 S BALTIMORE AVE 8925 S MACKINAW AVE 8925 S MACKINAW AVE 8925 S MACKINAW AVE 8925 S MACKINAW AVE 8925 S BURLEY AVE 10845 S BURLEY AVE 10845 S BURLEY AVE 10845 S BURLEY AVE 10829 S BURLEY AVE 10829 S BURLEY AVE 10829 S BURLEY AVE | Owned by City | RS-2 M1-2 RS-2 RS-2 RS-2 RS-2 C1-1 B2-2 RS-3 RS-2 RS-3 RS-2 M1-2 RS-2 RS-2 RS-3 RS-3 RS-3 RS-3 RS-3 RS-2 RS-3 RS-3 RS-2 RS-3 RS-2 RS-3 RS-2 RS-3 RS-2 RS-3 RS-2 RS-3 RS-2 RS-3 RS-2 RS-3 RS-2 RS-3 RS-2 RS-3 RS-2 RS-3 RS-2 RS-3 RS-2 RS-3 RS-2 RS-3 RS-2 RS-3 RS-2 RS-3 RS-2 RS-3 RS-2 RS-3 RS-2 RS-3 RS-2 RS-3 RS-2 RS-3 RS-2 RS-3 RS-2 RS-3 RS-2 RS-3 RS-2 RS-3 RS-2 RS-3 RS-3 RS-2 RS-3 RS-3 RS-3 RS-3 RS-3 RS-3 RS-3 RS-3 | 10 SOUTH CHICAGO 10 CALUMET HEIGHTS 10 EAST SIDE 10 SOUTH CHICAGO | Unverified Unverified Partially Verified Partially Verified Unverified | | |
| 26-05-105-034-0000 26-06-422-002-0000 26-18-205-032-0000 26-05-106-010-0000 26-30-306-021-0000 25-13-206-025-0000 25-13-206-026-0000 26-06-413-033-0000 26-06-413-033-0000 21-31-428-006-0000 21-31-428-006-0000 21-31-428-006-0000 26-30-400-031-0000 26-06-211-007-0000 26-06-210-038-0000 26-07-164-005-0000 26-07-164-005-0000 26-07-164-005-0000 26-05-100-0000 26-05-100-0000 26-05-100-00000 26-05-100-00000 26-05-100-00000 26-05-100-00000 26-05-100-000000 26-05-100-00000000 26-05-100-0000000000000000000000000000000 | 8926 S MACKINAW AVE 2917 E 94TH ST 10716 S BUFFALO AVE 8927 S MACKINAW AVE 2942 E 127TH ST 8804 S MACKINAW AVE 10706 S TORRENCE AVE 3214 E 93RD ST 8826 S MACKINAW AVE 8615 S BALTIMORE AVE 8458 S BUFFALO AVE 8815 S BALTIMORE AVE 8458 S BUFFALO AVE 8820 S MACKINAW AVE 10825 S BURLEY AVE 10049 S EWING AVE 8928 S MACKINAW AVE 10112 S COMMERCIAL AVE 8820 S MACKINAW AVE 10112 S COMMERCIAL AVE 8810 S HOUSTON AVE 8928 S MACKINAW AVE 10112 S COMMERCIAL AVE 8810 S HOUSTON AVE 8755 S BURLEY AVE 8030 S BALTIMORE AVE 8810 S HOUSTON AVE 8725 S MACKINAW AVE 8031 S BALTIMORE AVE 8822 S MACKINAW AVE 8032 S BALTIMORE AVE 8822 S MACKINAW AVE 8032 S BALTIMORE AVE 8032 S BALTIMORE AVE 8032 S BALTIMORE AVE 8032 S BALTIMORE AVE 8032 S BURLEY AVE 10849 S BURLEY AVE 10829 S BURLEY AVE 10821 S BURLEY AVE 10822 S BURLEY AVE 10823 S BURLEY AVE 10823 S BURLEY AVE 10823 S BURLEY AVE | Owned by City | RS-2 M1-2 RS-2 RS-2 RS-2 RS-2 RS-2 C1-1 B2-2 RS-3 RS-2 RS-3 RS-2 M1-2 RS-2 RS-2 RS-3 RS-3 RS-3 RS-3 RS-3 RS-3 RS-3 RS-2 RS-2 RS-2 RS-2 RS-2 RS-2 RS-2 RS-3 RS-2 RS-2 RS-2 RS-3 RS-2 RS-3 RS-3 RS-4 RS-2 RS-2 RS-3 RS-2 RS-3 RS-2 RS-3 RS-2 RS-3 RS-3 RS-3 RS-3 RS-3 RS-2 RS-3 RS-3 RS-3 RS-3 RS-3 RS-3 RS-3 RS-3 | 10 SOUTH CHICAGO 10 CALUMET HEIGHTS 10 EAST SIDE 10 SOUTH CHICAGO | Unverified Unverified Partially Verified Partially Verified Unverified | | |
| 26-05-105-034-0000 26-06-422-002-0000 26-18-205-032-0000 26-05-106-010-0000 26-30-306-021-0000 25-30-306-021-0000 25-13-206-026-0000 25-13-206-026-0000 25-13-206-026-0000 21-31-428-006-0000 21-31-428-006-0000 21-31-205-045-0000 26-06-211-007-0000 26-06-211-007-0000 26-08-117-001-0000 26-08-117-001-0000 26-08-117-001-0000 26-05-105-035-0000 21-31-412-004-0000 26-05-100-0000 21-31-412-004-0000 26-05-100-0000 21-31-417-001-0000 26-05-100-00000 21-31-417-001-0000 26-05-100-00000 26-05-100-00000 26-05-100-000000 26-05-100-000000 26-05-100-000000 26-05-100-0000000 26-05-100-0000000000000000000000000000000 | 8926 S MACKINAW AVE 2917 E 94TH ST 10716 S BUFFALO AVE 8927 S MACKINAW AVE 2942 E 127TH ST 8804 S MACKINAW AVE 10706 S TORRENCE AVE 3214 E 93RD ST 8226 S MACKINAW AVE 10706 S TORRENCE AVE 3214 E 93RD ST 8226 S MACKINAW AVE 8615 S BALTIMORE AVE 8438 S BUFFALO AVE 8438 S BUFFALO AVE 8437 S HOUSTON AVE 10325 S COMMERCIAL AVE 8820 S MACKINAW AVE 10325 S BURLEY AVE 10049 S EWING AVE 8928 S MACKINAW AVE 10112 S COMMERCIAL AVE 8426 S BALTIMORE AVE 8430 S BUSTEP AVE 8410 S HOUSTON AVE 8755 S BURLEY AVE 8630 S BALTIMORE AVE 8822 S MACKINAW AVE 10125 S MACKINAW AVE 10125 S MACKINAW AVE 10126 S BURLEY AVE 8630 S BURLEY AVE 8630 S BURLEY AVE 8630 S BURLEY AVE 8723 S BURLEY AVE 10829 S BURLEY AVE 10820 S BURLEY AVE 108323 S BURLEY AVE | Owned by City | RS-2 M1-2 RS-2 RS-2 RS-2 RS-2 RS-2 RS-3 RS-3 RS-3 RS-3 RS-2 M1-2 M1-1 RS-2 RS-3 RS-2 RS-2 RS-3 RS-2 RS-2 RS-3 RT-4 RS-3 RS-2 RS-2 RS-3 RT-4 RS-2 RS-2 RS-2 RS-2 RS-3 RT-4 RS-2 RS-2 RS-2 RS-2 RS-2 RS-2 RS-2 RS-3 RT-4 RS-2 RS-2 RS-2 RS-3 RT-4 RS-2 RS-2 RS-3 RT-4 RS-2 RS-2 RS-3 RT-4 RS-3 RT-4 RS-3 RT-4 RS-3 RT-4 RS-2 RS-2 RS-2 RS-2 RS-3 RT-4 RS-3 RS-2 RS-2 RS-3 RT-4 RS-3 RS-2 RS-2 RS-3 RS-3 RS-3 RS-3 RS-3 RS-3 RS-3 RS-3 | 10 SOUTH CHICAGO 10 CALUMET HEIGHTS 10 EAST SIDE 10 SOUTH CHICAGO 10 HEGEWISCH 10 SOUTH CHICAGO | Unverified Unverified Partially Verified Partially Verified Unverified | | |
| 26-05-105-034-0000 26-06-422-002-0000 26-03-106-010-0000 26-03-306-021-0000 25-03-306-021-0000 25-03-306-021-0000 25-13-206-026-0000 25-13-206-026-0000 25-13-206-026-0000 21-31-428-006-0000 21-31-428-006-0000 21-31-428-006-0000 26-06-211-007-0000 26-06-216-038-0000 26-05-103-029-0000 26-05-103-029-0000 26-05-105-038-0000 26-05-105-038-0000 26-05-105-038-0000 26-05-105-038-0000 26-05-106-00000 26-05-106-00000 26-05-106-00000 26-05-106-000000 26-05-106-0000000 26-05-106-00000000 26-05-106-0000000000000000000000000000000 | 8926 S MACKINAW AVE 2917 E 94TH ST 10716 S BUFFALO AVE 8927 S MACKINAW AVE 2942 E 127TH ST 8804 S MACKINAW AVE 10706 S TORRENCE AVE 3214 E 93RD ST 8826 S MACKINAW AVE 8615 S BALTIMORE AVE 8458 S BUFFALO AVE 8817 S HOUSTON AVE 3028 E 127TH ST 8925 S COMMERCIAL AVE 8820 S MACKINAW AVE 10825 S BURLEY AVE 10049 S EWING AVE 8928 S MACKINAW AVE 10112 S COMMERCIAL AVE 8810 S HOUSTON AVE 8928 S MACKINAW AVE 10112 S COMMERCIAL AVE 8810 S HOUSTON AVE 8928 S MACKINAW AVE 10112 S COMMERCIAL AVE 8810 S HOUSTON AVE 8925 S MACKINAW AVE 10112 S COMMERCIAL AVE 8810 S HOUSTON AVE 8755 S BURLEY AVE 8030 S BALTIMORE AVE 8925 S MACKINAW AVE 10825 S MACKINAW AVE 10825 S MACKINAW AVE 10821 S BURLEY AVE 10829 S BURLEY AVE | Owned by City | RS-2 M1-2 RS-2 RS-2 RS-2 RS-2 C1-1 RS-2 RS-2 RS-3 RS-2 RS-2 M1-2 RS-2 RS-3 RS-2 RS-3 RS-2 RS-3 RS-2 RS-3 RS-3 RS-2 RS-3 RS-2 RS-3 RS-2 RS-3 RS-2 RS-3 RS-2 RS-3 RS-2 RS-3 RS-2 RS-3 RS-2 RS-3 RS-2 RS-3 RS-2 RS-3 RS-2 RS-3 RS-2 RS-3 RS-2 RS-3 RS-2 RS-3 RS-2 RS-3 RS-2 RS-3 RS-2 RS-3 RS-2 RS-3 RS-2 RS-3 RS-2 RS-3 RS-2 RS-3 RS-2 RS-3 RS-2 RS-3 RS-2 RS-3 RS-2 RS-3 RS-3 RS-2 RS-3 RS-3 RS-3 RS-3 RS-3 RS-3 RS-3 RS-3 | 10 SOUTH CHICAGO 10 CALUMET HEIGHTS 10 EAST SIDE 10 SOUTH CHICAGO | Unverified Partially Verified Partially Verified Partially Verified Unverified | | |
| 26-05-105-034-0000 26-06-422-002-0000 26-18-205-032-0000 26-05-106-010-0000 26-30-306-021-0000 25-13-206-025-0000 25-13-206-025-0000 25-13-206-026-0000 21-31-2428-006-0000 21-31-428-006-0000 21-31-428-006-0000 25-30-400-031-0000 26-06-211-007-0000 26-06-211-007-0000 26-06-210-038-0000 26-07-164-005-0000 26-07-164-005-0000 26-07-164-005-0000 26-07-164-005-0000 26-07-164-005-0000 26-07-164-005-0000 26-07-164-005-0000 26-07-164-005-0000 26-07-164-005-0000 26-07-164-005-0000 26-07-164-005-0000 26-07-164-005-0000 26-07-100-00000 26-07-100-00000 26-07-100-00000 26-07-100-00000 26-07-100-00000 26-07-100-00000 26-07-100-000000 26-07-100-000000 26-07-100-0000000000000000000000000000000 | 8926 S MACKINAW AVE 2917 E 94TH ST 10716 S BUFFALO AVE 8927 S MACKINAW AVE 2942 E 127TH ST 8804 S MACKINAW AVE 10706 S TORRENCE AVE 3214 E 93RD ST 8826 S MACKINAW AVE 8615 S BALTIMORE AVE 8816 S BALTIMORE AVE 8815 S BUFFALO AVE 8817 S HOUSTON AVE 8028 E 127TH ST 8952 S COMMERCIAL AVE 8820 S MACKINAW AVE 10825 S BURLEY AVE 10049 S EWING AVE 8928 S MACKINAW AVE 10112 S COMMERCIAL AVE 8426 S BALTIMORE AVE 8810 S HOUSTON AVE 8925 S MACKINAW AVE 10112 S COMMERCIAL AVE 8810 S HOUSTON AVE 8925 S MACKINAW AVE 10112 S COMMERCIAL AVE 8426 S BALTIMORE AVE 8810 S HOUSTON AVE 8735 S BURLEY AVE 8030 S BALTIMORE AVE 8925 S MACKINAW AVE 80310 E 127TH ST 10845 S BURLEY AVE 10829 S BURLEY AVE 108323 S BURLEY AVE 108323 S BURLEY AVE 108323 S BURLEY AVE 108323 S BURLEY AVE | Owned by City | RS-2 M1-2 RS-2 RS-2 RS-2 RS-2 RS-2 C1-1 B2-2 RS-3 RS-2 RS-3 RS-2 RS-2 RS-2 RS-3 RS-3 RS-3 RS-3 RS-3 RS-3 RS-3 RS-2 RS-2 RS-2 RS-2 RS-2 RS-2 RS-2 RS-2 | 10 SOUTH CHICAGO 10 CALUMET HEIGHTS 10 EAST SIDE 10 SOUTH CHICAGO | Unverified Unverified Partially Verified Partially Verified Unverified Partially Verified Unverified Partially Verified Unverified | | |
| 26-05-105-034-0000 26-06-422-002-0000 26-18-205-032-0000 26-05-106-010-0000 26-30-306-021-0000 25-31-306-021-0000 25-13-206-026-0000 25-13-206-026-0000 25-13-206-026-0000 21-31-2205-045-0000 26-06-211-007-0000 26-30-400-031-0000 26-06-211-007-0000 26-08-117-001-0000 26-08-117-001-0000 26-08-117-001-0000 26-05-100-00000 21-31-412-004-0000 26-05-100-0000 21-31-412-001-0000 26-05-100-00000 21-31-412-001-0000 26-05-100-00000 21-31-412-001-0000 26-05-100-00000 21-31-412-001-00000 26-05-100-000000 26-05-100-000000 26-05-100-0000000 26-05-100-0000000000000000000000000000000 | 8926 S MACKINAW AVE 2917 E 94TH ST 10716 S BUFFALO AVE 8927 S MACKINAW AVE 2942 E 127TH ST 8804 S MACKINAW AVE 10706 S TORRENCE AVE 3214 E 93RD ST 8226 S MACKINAW AVE 8015 S BALTIMORE AVE 8415 S BOLTFALO AVE 8415 S BALTIMORE AVE 8428 S BUFFALO AVE 8428 S BUFFALO AVE 8428 S BUFFALO AVE 8428 S BUFFALO AVE 8420 S MACKINAW AVE 10825 S BURLEY AVE 10049 S EWING AVE 8928 S MACKINAW AVE 10112 S COMMERCIAL AVE 8426 S BALTIMORE AVE 8426 S BALTIMORE AVE 8430 S BUSTEY AVE 10112 S COMMERCIAL AVE 8426 S BALTIMORE AVE 8430 S BUSTEY AVE 8630 S BALTIMORE AVE 8630 S BURLEY AVE 8630 S BURLEY AVE 8630 S BURLEY AVE 8631 S BURLEY AVE 8632 S BURLEY AVE 8632 S BURLEY AVE 8632 S BURLEY AVE 8633 S BURLEY AVE 8634 S BURLEY AVE 8723 S BURLEY AVE | Owned by City | RS-2 M1-2 RS-2 RS-2 RS-2 RS-2 RS-2 RS-3 RS-3 RS-3 RS-2 B1-2 M1-2 M1-1 RS-2 RS-3 RS-2 RS-2 RS-3 RS-2 RS-2 RS-3 RT-4 RS-3 RS-2 RS-2 RS-3 RT-4 RS-3 RS-2 RS-2 RS-2 RS-2 RS-2 RS-2 RS-3 RT-4 RS-3 RT-4 RS-2 RS-2 RS-2 RS-2 RS-2 RS-3 RT-4 RS-3 RS-2 RS-2 RS-3 RT-4 RS-3 RS-2 RS-3 RT-4 RS-3 RS-2 RS-3 RT-4 RS-3 RS-2 RS-3 RS-2 RS-3 RS-3 RS-3 RS-2 RS-3 RS-2 RS-3 RS-2 RS-3 RS-2 RS-3 RS-2 RS-3 RS-3 RS-2 RS-3 RS-2 RS-3 RS-2 RS-3 RS-3 RS-3 RS-3 RS-3 RS-3 RS-3 RS-3 | 10 SOUTH CHICAGO 10 CALUMET HEIGHTS 10 EAST SIDE 10 SOUTH CHICAGO | Unverified Unverified Partially Verified Partially Verified Unverified Partially Verified Unverified | | |
| 26-05-105-034-0000 26-06-422-002-0000 26-03-106-010-0000 26-03-306-021-0000 26-03-306-021-0000 25-03-20-0000 25-103-025-0000 25-13-206-026-0000 26-06-413-033-0000 26-06-413-033-0000 21-31-428-006-0000 21-31-428-006-0000 26-06-211-007-0000 26-06-210-0000 26-06-210-0000 26-05-103-029-0000 26-103-029-0000 26-05-105-035-0000 26-05-105-035-0000 26-05-106-0000 26-05-106-0000 26-05-106-0000 26-05-106-0000 26-05-106-0000 26-05-106-0000 26-05-106-00000 26-05-106-00000 26-05-106-00000 26-05-106-000000 26-05-106-000000 26-05-106-0000000 26-05-106-0000000 26-05-106-0000000000000000000000000000000 | 8926 S MACKINAW AVE 2917 E 94TH ST 10716 S BUFFALO AVE 8927 S MACKINAW AVE 2942 E 127TH ST 8804 S MACKINAW AVE 10706 S TORRENCE AVE 3214 E 93RD ST 8826 S MACKINAW AVE 8615 S BALTIMORE AVE 8458 S BUFFALO AVE 8817 S HOUSTON AVE 3028 E 127TH ST 8952 S COMMERCIAL AVE 8820 S MACKINAW AVE 10825 S BURLEY AVE 10049 S EWING AVE 8928 S MACKINAW AVE 10112 S COMMERCIAL AVE 8820 S MACKINAW AVE 10112 S COMMERCIAL AVE 8826 S BURLEY AVE 10049 S EWING AVE 8928 S MACKINAW AVE 10112 S COMMERCIAL AVE 8810 S HOUSTON AVE 8755 S BURLEY AVE 8630 S BALTIMORE AVE 8925 S MACKINAW AVE 1012 S HOUSTON AVE 8755 S BURLEY AVE 10829 S MACKINAW AVE 10829 S BURLEY AVE 10830 S BUFFALO AVE 3058 E 93RD ST 9610 S AVENUE M 10758 S TORRENCE AVE 10334 S HOXIE AVE | Owned by City | RS-2 M1-2 RS-2 RS-2 RS-2 RS-2 C1-1 B2-2 RS-3 RS-2 RS-3 RS-2 RS-2 M1-1 RS-2 RS-2 RS-3 RS-2 RS-2 RS-2 RS-2 RS-3 RS-2 RS-2 RS-2 RS-3 RS-2 RS-2 RS-3 RS-2 RS-2 RS-2 RS-3 RS-2 RS-2 RS-2 RS-3 RS-2 RS-2 RS-2 RS-2 RS-3 RS-2 RS-2 RS-3 RS-2 RS-2 RS-3 RS-2 RS-3 RS-2 RS-3 RS-2 RS-3 RS-2 RS-3 RS-2 RS-3 RS-2 RS-2 RS-3 RS-2 RS-3 RS-2 RS-3 RS-2 RS-2 RS-3 RS-2 RS-2 RS-2 RS-2 RS-2 RS-3 RS-2 RS-2 RS-2 RS-2 RS-2 RS-2 RS-2 RS-2 | 10 SOUTH CHICAGO 10 CALUMET HEIGHTS 10 EAST SIDE 10 SOUTH CHICAGO | Unverified Unverified Partially Verified Partially Verified Unverified | | |
| 26-05-105-034-0000 26-06-422-002-0000 26-18-205-032-0000 26-35-106-010-0000 26-33-306-021-0000 25-33-206-025-0000 25-13-206-026-0000 25-13-206-026-0000 21-31-228-006-0000 21-31-428-006-0000 21-31-428-006-0000 25-31-408-0000 26-06-210-0000 26-06-210-0000 26-06-210-0000 26-06-210-0000 26-06-210-0000 26-06-210-0000 26-05-103-0000 26-05-103-0000 26-05-103-0000 26-05-103-0000 26-05-103-0000 26-05-103-0000 26-05-103-0000 26-05-103-0000 26-05-103-0000 26-05-103-00000 26-05-103-00000 26-05-103-00000 26-05-103-00000 26-05-103-00000 26-05-103-00000 26-05-103-00000 26-05-103-00000 26-05-103-00000 26-05-103-00000 26-05-103-00000 26-05-103-000000 26-05-103-00000000000000000000000000000000 | 8926 S MACKINAW AVE 2917 E 94TH ST 10716 S BUFFALO AVE 8927 S MACKINAW AVE 2942 E 127TH ST 8804 S MACKINAW AVE 10706 S TORRENCE AVE 3214 E 93RD ST 8826 S MACKINAW AVE 6115 S BALTIMORE AVE 8816 S BALTIMORE AVE 8817 S HOUSTON AVE 8028 E 127TH ST 8952 S COMMERCIAL AVE 8820 S MACKINAW AVE 10825 S BURLEY AVE 10049 S EWING AVE 8928 S MACKINAW AVE 10112 S COMMERCIAL AVE 8810 S HOUSTON AVE 8928 S MACKINAW AVE 10112 S COMMERCIAL AVE 8810 S HOUSTON AVE 8925 S MACKINAW AVE 10112 S COMMERCIAL AVE 8810 S HOUSTON AVE 8925 S MACKINAW AVE 10112 S COMMERCIAL AVE 8810 S HOUSTON AVE 8735 S BURLEY AVE 8030 S BALTIMORE AVE 8925 S MACKINAW AVE 80310 E 127TH ST 10845 S BURLEY AVE 8032 S BURLEY AVE 8033 S BURLEY AVE 8032 S BURLEY AVE 8032 S BURLEY AVE 8033 S BURLEY AVE 8031 S BURLEY AVE 8031 S BURLEY AVE 8032 S BURLEY AVE 8031 S BURLEY AVE 8032 S BURLEY AVE 8031 S BURLEY AVE 8032 S BURLEY AVE 8031 S BURLEY AVE 8032 S BURLEY AVE 8033 S BURLEY AVE | Owned by City | RS-2 M1-2 RS-2 RS-2 RS-2 RS-2 RS-2 C1-1 B2-2 RS-3 RS-3 RS-3 RS-2 M1-1 RS-2 RS-2 RS-3 RS-3 RS-3 RS-3 RS-3 RS-2 RS-2 RS-2 RS-2 RS-2 RS-2 RS-2 RS-2 | 10 SOUTH CHICAGO 10 CALUMET HEIGHTS 10 EAST SIDE 10 SOUTH CHICAGO 10 SOUTH DEERING 10 SOUTH DEERING 10 SOUTH DEERING | Unverified Unverified Partially Verified Partially Verified Unverified | | |
| 26-05-105-034-0000 26-06-422-002-0000 26-03-106-010-0000 26-03-306-021-0000 26-03-306-021-0000 25-03-20-0000 25-103-025-0000 25-13-206-026-0000 26-06-413-033-0000 26-06-413-033-0000 21-31-428-006-0000 21-31-428-006-0000 26-06-211-007-0000 26-06-210-0000 26-06-210-0000 26-05-103-029-0000 26-103-029-0000 26-05-105-035-0000 26-05-105-035-0000 26-05-106-0000 26-05-106-0000 26-05-106-0000 26-05-106-0000 26-05-106-0000 26-05-106-0000 26-05-106-00000 26-05-106-00000 26-05-106-00000 26-05-106-000000 26-05-106-000000 26-05-106-0000000 26-05-106-0000000 26-05-106-0000000000000000000000000000000 | 8926 S MACKINAW AVE 2917 E 94TH ST 10716 S BUFFALO AVE 8927 S MACKINAW AVE 2942 E 127TH ST 8804 S MACKINAW AVE 10706 S TORRENCE AVE 3214 E 93RD ST 8826 S MACKINAW AVE 8615 S BALTIMORE AVE 8458 S BUFFALO AVE 8817 S HOUSTON AVE 3028 E 127TH ST 8952 S COMMERCIAL AVE 8820 S MACKINAW AVE 10825 S BURLEY AVE 10049 S EWING AVE 8928 S MACKINAW AVE 10112 S COMMERCIAL AVE 8820 S MACKINAW AVE 10112 S COMMERCIAL AVE 8826 S BURLEY AVE 10049 S EWING AVE 8928 S MACKINAW AVE 10112 S COMMERCIAL AVE 8810 S HOUSTON AVE 8755 S BURLEY AVE 8630 S BALTIMORE AVE 8925 S MACKINAW AVE 1012 S HOUSTON AVE 8755 S BURLEY AVE 10829 S MACKINAW AVE 10829 S BURLEY AVE 10830 S BUFFALO AVE 3058 E 93RD ST 9610 S AVENUE M 10758 S TORRENCE AVE 10334 S HOXIE AVE | Owned by City | RS-2 M1-2 RS-2 RS-2 RS-2 RS-2 C1-1 B2-2 RS-3 RS-2 RS-3 RS-2 RS-2 M1-1 RS-2 RS-2 RS-3 RS-2 RS-2 RS-2 RS-2 RS-3 RS-2 RS-2 RS-2 RS-3 RS-2 RS-2 RS-3 RS-2 RS-2 RS-2 RS-3 RS-2 RS-2 RS-2 RS-3 RS-2 RS-2 RS-2 RS-2 RS-3 RS-2 RS-2 RS-3 RS-2 RS-2 RS-3 RS-2 RS-3 RS-2 RS-3 RS-2 RS-3 RS-2 RS-3 RS-2 RS-3 RS-2 RS-2 RS-3 RS-2 RS-3 RS-2 RS-3 RS-2 RS-2 RS-3 RS-2 RS-2 RS-2 RS-2 RS-2 RS-3 RS-2 RS-2 RS-2 RS-2 RS-2 RS-2 RS-2 RS-2 | 10 SOUTH CHICAGO 10 CALUMET HEIGHTS 10 EAST SIDE 10 SOUTH CHICAGO | Unverified Unverified Partially Verified Partially Verified Unverified | | |
| 26-05-105-034-0000 26-06-422-002-0000 26-106-012-0000 26-30-306-021-0000 26-30-306-021-0000 25-31-306-021-0000 25-13-206-026-0000 25-13-206-026-0000 25-13-206-032-0000 21-31-428-006-0000 21-31-428-006-0000 26-30-400-031-0000 26-06-211-007-0000 26-08-117-001-0000 26-08-117-001-0000 26-08-117-001-0000 26-05-105-035-0000 26-05-105-035-0000 26-05-106-029-0000 21-31-412-004-0000 26-05-100-006-0000 26-05-100-006-0000 26-05-100-006-0000 26-05-100-006-0000 26-05-100-006-0000 26-05-100-006-0000 26-05-100-006-0000 26-05-100-006-0000 26-05-100-006-0000 26-05-100-006-0000 26-05-100-006-0000 26-05-100-006-0000 26-05-100-006-0000 26-05-100-006-0000 26-05-100-006-0000 26-05-100-006-0000 26-05-100-006-0000 26-05-100-006-0000 26-05-101-006-0000 26-05-101-006-0000 26-05-101-006-0000 26-05-101-006-0000 25-05-101-006-0000 25-05-101-006-0000 25-05-101-006-0000 25-05-101-006-0000 25-05-101-006-0000 25-05-101-006-0000 25-05-101-006-0000 25-05-101-006-0000 25-05-101-006-0000 25-05-101-006-0000 25-05-101-006-0000 25-05-101-006-0000 25-05-101-006-0000 25-05-101-006-0000 25-05-101-006-0000 25-05-101-006-0000 25-05-101-006-0000 25-05-101-006-0000 25-05-101-006-0000 25-05-101-006-0000 25-05-101-006-0000 25-05-101-006-0000 25-05-101-006-0000 25-05-101-006-0000 25-05-101-006-0000 25-05-101-006-0000 25-05-101-006-0000 25-05-101-006-0000 25-05-101-006-0000 25-05-101-006-0000 25-05-101-006-0000 25-05-101-006-0000 25-05-101-006-0000 25-05-101-006-0000 25-05-101-006-0000 25-05-101-006-0000 25-05-101-006-0000 25-05-101-006-0000 25-05-101-006-0000 25-05-101-006-0000 25-05-101-006-0000 25-05-101-006-0000 25-05-101-006-0000 25-05-101-006-0000 25-05-101-006-0000 | 8926 S MACKINAW AVE 2917 E 94TH ST 10716 S BUFFALO AVE 8927 S MACKINAW AVE 2942 E 127TH ST 8804 S MACKINAW AVE 10706 S TORRENCE AVE 3214 E 93RD ST 8226 S MACKINAW AVE 10706 S TORRENCE AVE 3214 E 93RD ST 8226 S MACKINAW AVE 8615 S BALTIMORE AVE 8458 S BUFFALO AVE 8458 S BUFFALO AVE 8458 S BUFFALO AVE 8458 S BUFFALO AVE 8520 S MACKINAW AVE 10325 S LURLEY AVE 10049 S EWING AVE 8928 S MACKINAW AVE 10112 S COMMERCIAL AVE 8426 S BALTIMORE AVE 8426 S BALTIMORE AVE 8430 S HOUSTON AVE 8530 S BURLEY AVE 8630 S BALTIMORE AVE 8525 S MACKINAW AVE 10125 S MACKINAW AVE 10125 S MACKINAW AVE 8630 S BALTIMORE AVE 8525 S MACKINAW AVE 8630 S BALTIMORE AVE 8525 S MACKINAW AVE 8622 S MACKINAW AVE 8623 S BURLEY AVE 8623 S BURLEY AVE 8623 S BURLEY AVE 8723 S BURLEY AVE 10824 S BURLEY AVE 10825 S BURLEY AVE 10826 S BURLEY AVE 10826 S BURLEY AVE 10827 S BURLEY AVE 10828 S BURLEY AVE 10828 S BURLEY AVE 10829 S BURLEY AVE 10830 S BURLEY AVE 10830 S BURLEY AVE 10830 S BURLEY AVE 10831 S BURLEY AVE 10830 S BURLEY AVE 10831 S BURLEY AVE 10830 S BURLEY AVE 10831 S BURLEY AVE 10830 S BURLEY AVE | Owned by City | RS-2 M1-2 RS-2 RS-2 RS-2 RS-2 RS-2 RS-3 RS-3 RS-3 RS-2 B1-2 M1-2 M1-2 M1-2 RS-3 RS-2 RS-2 RS-3 RS-2 RS-2 RS-3 RT-4 RS-3 RS-2 RS-2 RS-2 RS-2 RS-2 RS-2 RS-2 RS-2 | 10 SOUTH CHICAGO 10 CALUMET HEIGHTS 10 EAST SIDE 10 SOUTH CHICAGO 10 SOUTH DEERING 10 SOUTH CHICAGO 10 HEGEWISCH 10 SOUTH CHICAGO 10 SOUTH CHICAGO 10 SOUTH CHICAGO 10 FAST SIDE 10 SOUTH CHICAGO | Unverified Unverified Partially Verified Partially Verified Unverified | | |
| 26-05-105-034-0000 26-06-422-002-0000 26-08-205-032-0000 26-05-106-010-0000 26-30-306-021-0000 25-05-103-025-0000 25-13-206-026-0000 26-06-413-033-0000 26-06-413-033-0000 21-31-428-006-0000 21-31-428-006-0000 26-06-211-007-0000 26-06-211-007-0000 26-06-210-008-0000 26-05-103-029-0000 26-108-101-00000 26-05-105-003-0000 26-05-105-003-0000 26-05-106-009-0000 26-05-106-009-0000 26-05-106-009-0000 26-05-106-009-0000 26-05-106-009-0000 26-05-106-009-0000 26-05-106-009-0000 26-05-106-009-0000 26-05-106-009-0000 26-05-106-009-0000 26-05-103-030-0000 26-05-103-030-0000 26-05-103-030-0000 26-05-103-030-0000 26-05-103-030-0000 26-05-103-030-0000 26-05-103-030-0000 26-05-103-030-0000 26-05-103-030-0000 26-05-103-030-0000 26-05-103-030-0000 26-05-133-026-0000 25-33-32-03-0000 21-32-201-040-0000 25-05-313-026-0000 25-13-206-047-0000 21-31-208-047-0000 21-31-208-017-00000 25-13-12-03-017-00000 25-13-12-03-017-00000 25-13-12-03-017-00000 25-13-12-03-017-00000 25-13-12-03-017-00000 25-13-12-03-017-00000 25-13-12-03-017-00000 25-13-12-03-017-00000 25-13-12-03-017-00000 25-13-12-03-017-00000 25-13-12-03-017-00000 25-13-12-03-017-00000 25-13-12-03-017-00000 25-13-12-03-017-00000 25-13-12-03-017-00000 25-13-12-03-017-00000 25-13-12-03-017-00000 25-13-12-03-017-00000 25-13-12-03-017-00000 25-13-12-03-017-00000 25-13-12-03-017-00000 25-13-12-03-017-00000 25-13-12-03-017-00000 25-13-12-03-017-00000 25-13-12-03-017-00000 25-13-12-03-017-00000 25-13-12-03-017-00000 25-13-12-03-017-00000 25-13-12-03-017-00000 25-13-12-03-017-00000 25-13-12-03-017-00000 25-13-12-03-017-00000 25-13-12-03-017-00000 25-13-12-03-017-00000 25-13-12-03-017-00000 25-13-12-03-017-00000 | 8926 S MACKINAW AVE 2917 E 94TH ST 10716 S BUFFALO AVE 8927 S MACKINAW AVE 2942 E 127TH ST 8804 S MACKINAW AVE 10706 S TORRENCE AVE 3214 E 93RD ST 8826 S MACKINAW AVE 8615 S BALTIMORE AVE 8815 S BALTIMORE AVE 8817 S HOUSTON AVE 8015 S BALTIMORE AVE 8818 S BUFFALO AVE 8810 S MACKINAW AVE 10825 S BURLEY AVE 10049 S EWINIO AVE 8928 S MACKINAW AVE 10112 S COMMERCIAL AVE 8810 S HOUSTON AVE 8825 S MACKINAW AVE 10112 S COMMERCIAL AVE 8816 S BALTIMORE AVE 8817 S BURLEY AVE 8810 S BALTIMORE AVE 8825 S MACKINAW AVE 1012 S BURLEY AVE 10829 S BURLEY AVE 10830 S BUFFALO AVE 10830 S BUFFALO AVE 10836 S SOR BOS ST 9610 S AVENUE M 10758 S TORRENCE AVE 10338 S TORRENCE AVE 10338 S COMMERCIAL AVE 10033 S COMMERCIAL AVE 10033 S COMMERCIAL AVE 10035 S S OMMERCIAL AVE 10035 S COMMERCIAL AVE 10348 S AVENUE L | Owned by City | RS-2 M1-2 RS-2 RS-2 RS-2 RS-2 C1-1 B2-2 RS-3 RS-3 RS-4 RS-2 RS-2 RS-3 RS-3 RS-3 RS-3 RS-3 RS-3 RS-3 RS-3 | 10 SOUTH CHICAGO 10 CALUMET HEIGHTS 10 EAST SIDE 10 SOUTH CHICAGO 10 SOUTH | Unverified Unverified Partially Verified Partially Verified Unverified | | |
| 26-05-105-034-0000 26-06-422-002-0000 26-08-205-032-0000 26-05-106-010-0000 26-30-306-021-0000 25-30-306-021-0000 25-31-206-026-0000 25-31-206-026-0000 25-31-206-026-0000 21-31-428-006-0000 21-31-428-006-0000 26-05-103-029-0000 26-05-103-029-0000 26-05-103-029-0000 26-05-103-029-0000 26-05-105-035-0000 26-05-105-035-0000 26-05-105-035-0000 26-05-106-020-0000 26-05-106-020-0000 26-05-106-020-0000 26-05-106-020-0000 26-05-106-0000 26-05-106-00000 26-05-106-00000 26-05-106-00000 26-05-106-00000 26-05-106-00000 26-05-106-000000 26-05-103-030-0000 26-05-103-030-0000 26-05-103-030-0000 26-05-103-030-0000 26-05-103-030-0000 26-05-103-030-0000 26-05-103-030-0000 26-05-103-030-0000 26-05-130-030-0000 26-05-130-030-0000 26-05-130-030-0000 26-05-130-030-0000 26-05-130-030-0000 26-05-130-00000 26-05-130-000000 26-05-102-005-00000 25-13-248-016-0000 25-13-248-016-0000 25-13-12-007-00000 26-05-105-000000 26-05-105-000000 26-05-105-000000 26-05-105-0000000 26-05-105-0000000000000000000000000000000 | 8926 S MACKINAW AVE 2917 E 94TH ST 10716 S BUFFALO AVE 8927 S MACKINAW AVE 2942 E 127TH ST 8804 S MACKINAW AVE 10706 S TORRENCE AVE 3214 E 93RD ST 8826 S MACKINAW AVE 6115 S BALTIMORE AVE 8816 S BALTIMORE AVE 8817 S HOUSTON AVE 8028 E 127TH ST 8952 S COMMERCIAL AVE 8820 S MACKINAW AVE 10825 S BURLEY AVE 10049 S EWING AVE 8928 S MACKINAW AVE 10112 S COMMERCIAL AVE 8821 S HOUSTON AVE 8928 S MACKINAW AVE 10112 S COMMERCIAL AVE 8810 S HOUSTON AVE 8925 S MACKINAW AVE 10112 S COMMERCIAL AVE 8810 S HOUSTON AVE 8925 S MACKINAW AVE 10112 S COMMERCIAL AVE 8810 S HOUSTON AVE 8735 S BURLEY AVE 8030 S BALTIMORE AVE 8925 S MACKINAW AVE 80310 E 127TH ST 10845 S BURLEY AVE 10829 S BURLEY AVE 10830 S BURLEY AVE 10930 S AVENUE M 10758 S TORRENCE AVE 10931 S COMMERCIAL AVE 10931 S DURLEY AVE 10931 S DURLEY AVE 10931 S DURLEY AVE | Owned by City | RS-2 M1-2 RS-2 RS-2 RS-2 RS-2 RS-2 C1-1 RS-2 RS-3 RS-3 RS-2 RS-2 RS-2 RS-3 RS-3 RS-3 RS-3 RS-3 RS-3 RS-2 RS-2 RS-2 RS-2 RS-2 RS-3 RS-2 RS-2 RS-2 RS-3 RS-2 RS-3 RS-2 RS-2 RS-2 RS-3 RS-3 RS-2 RS-3 RS-3 RS-3 RS-2 RS-2 RS-3 RS-3 RS-3 RS-3 RS-3 RS-3 RS-3 RS-3 | 10 SOUTH CHICAGO 10 CALUMET HEIGHTS 10 EAST SIDE 10 SOUTH CHICAGO | Unverified Unverified Partially Verified Partially Verified Unverified | | |
| 26-05-105-034-0000 26-06-422-002-0000 26-18-205-032-0000 26-30-106-010-0000 26-30-306-021-0000 25-31-206-025-0000 25-31-206-025-0000 25-31-206-026-0000 21-31-428-006-0000 21-31-428-006-0000 26-30-400-031-0000 26-30-400-031-0000 26-30-400-031-0000 26-30-400-031-0000 26-30-400-031-0000 26-05-103-029-0000 26-05-103-029-0000 26-05-103-029-0000 26-05-103-029-0000 26-05-103-029-0000 26-05-103-029-0000 26-05-103-039-0000 26-05-100-0000 26-05-100-00000 26-05-100-0000 26-05-100-0000 26-05-100-0000 26-05-100-0000 26-05-100-0000 26-05-100-0000 26-05-100-0000 26-05-100-0000 26-05-100-00000 26-05-100-0000000 26-05-100-00000000 26-05-100-0000000000000000000000000000000 | 8926 S MACKINAW AVE 2917 E 94TH ST 10716 S BUFFALO AVE 8927 S MACKINAW AVE 2942 E 127TH ST 8804 S MACKINAW AVE 10706 S TORRENCE AVE 3214 E 93RD ST 8826 S MACKINAW AVE 6115 S BALTIMORE AVE 8816 S BALTIMORE AVE 8817 S HOUSTON AVE 8828 S BUFFALO AVE 8817 S HOUSTON AVE 10825 S BURLEY AVE 10049 S EWING AVE 8928 S MACKINAW AVE 10112 S COMMERCIAL AVE 8820 S MACKINAW AVE 10112 S COMMERCIAL AVE 8810 S HOUSTON AVE 8928 S MACKINAW AVE 10112 S COMMERCIAL AVE 8826 S BALTIMORE AVE 8810 S HOUSTON AVE 8925 S MACKINAW AVE 10112 S COMMERCIAL AVE 8810 S HOUSTON AVE 8755 S BURLEY AVE 8030 S BALTIMORE AVE 8925 S MACKINAW AVE 8031 S BALTIMORE AVE 8925 S MACKINAW AVE 8032 S BURLEY AVE 8032 S BURLEY AVE 8032 S BURLEY AVE 10829 S BURLEY AVE 10830 S BURLEY AVE 10938 S S S S S S S S S S S S S S S S S S S | Owned by City | RS-2 M1-2 RS-2 RS-2 RS-2 RS-2 RS-2 RS-3 RS-2 RS-3 RS-3 RS-2 M1-2 RS-2 RS-3 RS-3 RS-3 RS-3 RS-3 RS-2 RS-2 RS-2 RS-2 RS-2 RS-2 RS-3 RS-3 RS-3 RS-2 RS-2 RS-2 RS-2 RS-3 RS-3 RS-3 RS-3 RS-3 RS-3 RS-3 RS-3 | 10 SOUTH CHICAGO 10 CALUMET HEIGHTS 10 EAST SIDE 10 SOUTH CHICAGO 10 SOUTH DEERING 10 SOUTH CHICAGO 10 SOUTH CHICAGO 10 SOUTH CHICAGO 10 HEGEWISCH 10 SOUTH CHICAGO | Unverified Unverified Partially Verified Partially Verified Unverified | | |
| 26-05-105-034-0000 26-06-422-002-0000 26-03-106-010-0000 26-30-306-021-0000 26-30-306-021-0000 25-13-206-025-0000 25-13-206-025-0000 25-13-206-025-0000 25-13-206-025-0000 21-31-428-005-0000 21-31-428-005-0000 26-30-400-031-0000 26-30-400-031-0000 26-30-400-031-0000 26-31-0000 26-31-0000 26-31-0000 26-31-0000 26-31-0000 26-31-0000 26-31-0000 26-31-0000 26-31-0000 26-31-0000 26-31-0000 26-31-0000 26-31-0000 26-31-0000 26-31-0000 26-31-0000 26-31-0000 26-31-0000 26-31-0000 26-31-0000 26-31-0000 26-31-0000 26-31-0000 26-31-0000 26-31-00000 26-31-00000 26-31-00000 26-31-00000 26-31-000000 26-31-00000000000000000000000000000000000 | 8926 S MACKINAW AVE 2917 E 94TH ST 10716 S BUFFALO AVE 8927 S MACKINAW AVE 2942 E 127TH ST 8804 S MACKINAW AVE 10706 S TORRENCE AVE 3214 E 93RD ST 8826 S MACKINAW AVE 8615 S BALTIMORE AVE 8817 S HOUSTON AVE 8817 S HOUSTON AVE 8817 S HOUSTON AVE 8820 S MACKINAW AVE 10825 S BURLEY AVE 10049 S EWING AVE 8820 S MACKINAW AVE 10112 S COMMERCIAL AVE 8826 S MACKINAW AVE 10112 S COMMERCIAL AVE 8810 S HOUSTON AVE 8810 S HOUSTON AVE 8810 S HOUSTON AVE 8825 S MACKINAW AVE 10112 S COMMERCIAL AVE 8810 S HOUSTON AVE 8825 S MACKINAW AVE 10112 S COMMERCIAL AVE 8810 S HOUSTON AVE 8825 S MACKINAW AVE 10112 S COMMERCIAL AVE 8810 S BURLEY AVE 8821 S BURLEY AVE 8925 S MACKINAW AVE 10829 S BURLEY AVE 1028 E 127TH ST 10845 S BURLEY AVE 10829 S BURLEY AVE 10830 S BUFFALO AVE 8311 S BURLEY AVE 10536 S SORBORD ST 9610 S AVENUE M 10758 S TORRENCE AVE 8395 B SATIMORE AVE 10345 S HOMER AVE 10345 S HOMER AVE 10345 S AVENUE M 10758 S TORRENCE AVE 8940 S MACKINAW AVE 10345 S AVENUE L 10033 S COMMERCIAL AVE 10345 S AVENUE L 10700 S BURLEY AVE | Owned by City | RS-2 M1-2 RS-2 RS-2 RS-2 RS-2 C1-1 RS-2 RS-3 RS-2 RS-3 RS-2 RS-2 RS-2 RS-2 RS-3 RS-3 RS-3 RS-3 RS-3 RS-3 RS-2 RS-2 RS-2 RS-2 RS-2 RS-2 RS-2 RS-2 | 10 SOUTH CHICAGO 10 CALUMET HEIGHTS 10 EAST SIDE 10 SOUTH CHICAGO | Unverified Unverified Partially Verified Partially Verified Unverified | | |
| 26-05-105-034-0000 26-06-422-002-0000 26-08-20-0000 26-03-106-010-0000 26-03-306-021-0000 26-03-306-021-0000 26-03-306-021-0000 26-03-30-30000 26-03-30-30000 26-03-30-30000 21-31-32-06-026-0000 21-31-428-006-0000 26-03-400-031-0000 26-05-103-029-0000 26-103-029-0000 26-103-029-0000 26-05-103-029-0000 26-05-103-029-0000 26-05-103-029-0000 26-05-103-029-0000 26-05-103-030-0000 26-05-103-030-0000 26-05-103-030-0000 26-05-103-030-0000 26-05-104-00000 26-05-104-00000 26-05-104-00000 26-05-104-00000 26-05-104-00000 26-05-103-030-00000 26-05-103-030-00000 26-05-103-030-00000 26-05-103-030-00000 26-05-103-030-00000 26-05-103-030-00000 26-05-103-030-00000 26-05-103-030-00000 26-05-103-030-00000 26-05-1103-0000000000000000000000000000000 | 8926 S MACKINAW AVE 2917 E 94TH ST 10716 S BUFFALO AVE 8927 S MACKINAW AVE 2942 E 127TH ST 8804 S MACKINAW AVE 10706 S TORRENCE AVE 3214 E 93RD ST 8826 S MACKINAW AVE 8215 S BALTIMORE AVE 8458 S BUFFALO AVE 8817 S HOUSTON AVE 3028 E 127TH ST 8952 S COMMERCIAL AVE 8820 S MACKINAW AVE 10825 S BURLEY AVE 10049 S EWING AVE 8928 S MACKINAW AVE 10112 S COMMERCIAL AVE 8810 S HOUSTON AVE 8928 S MACKINAW AVE 10112 S COMMERCIAL AVE 8810 S HOUSTON AVE 8755 S BURLEY AVE 8030 S BALTIMORE AVE 8810 S HOUSTON AVE 8725 S BURLEY AVE 10845 S BURLEY AVE 8030 S BALTIMORE AVE 8725 S MACKINAW AVE 8725 S BURLEY AVE 8723 S BURLEY AVE | Owned by City Ow | RS-2 M1-2 RS-2 RS-2 RS-2 RS-2 RS-2 RS-2 RS-3 RS-2 RS-3 RS-2 RS-2 RS-2 RS-2 RS-3 RS-3 RS-3 RS-3 RS-3 RS-2 RS-2 RS-2 RS-2 RS-2 RS-2 RS-2 RS-2 | 10 SOUTH CHICAGO 10 CALUMET HEIGHTS 10 EAST SIDE 10 SOUTH CHICAGO 10 SOUTH DEERING 10 FAST SIDE 10 SOUTH CHICAGO | Unverified Unverified Partially Verified Partially Verified Unverified | | |
| 26-05-105-034-0000 26-06-422-002-0000 26-03-106-010-0000 26-30-306-021-0000 26-30-306-021-0000 25-13-206-025-0000 25-13-206-025-0000 25-13-206-025-0000 25-13-206-025-0000 21-31-428-005-0000 21-31-428-005-0000 26-30-400-031-0000 26-30-400-031-0000 26-30-400-031-0000 26-31-0000 26-31-0000 26-31-0000 26-31-0000 26-31-0000 26-31-0000 26-31-0000 26-31-0000 26-31-0000 26-31-0000 26-31-0000 26-31-0000 26-31-0000 26-31-0000 26-31-0000 26-31-0000 26-31-0000 26-31-0000 26-31-0000 26-31-0000 26-31-0000 26-31-0000 26-31-0000 26-31-0000 26-31-00000 26-31-00000 26-31-00000 26-31-00000 26-31-000000 26-31-00000000000000000000000000000000000 | 8926 S MACKINAW AVE 2917 E 94TH ST 10716 S BUFFALO AVE 8927 S MACKINAW AVE 2942 E 127TH ST 8804 S MACKINAW AVE 10706 S TORRENCE AVE 3214 E 93RD ST 8826 S MACKINAW AVE 8615 S BALTIMORE AVE 8817 S HOUSTON AVE 8817 S HOUSTON AVE 8817 S HOUSTON AVE 8820 S MACKINAW AVE 10825 S BURLEY AVE 10049 S EWING AVE 8820 S MACKINAW AVE 10112 S COMMERCIAL AVE 8826 S MACKINAW AVE 10112 S COMMERCIAL AVE 8810 S HOUSTON AVE 8810 S HOUSTON AVE 8810 S HOUSTON AVE 8825 S MACKINAW AVE 10112 S COMMERCIAL AVE 8810 S HOUSTON AVE 8825 S MACKINAW AVE 10112 S COMMERCIAL AVE 8810 S HOUSTON AVE 8825 S MACKINAW AVE 10112 S COMMERCIAL AVE 8810 S BURLEY AVE 8821 S BURLEY AVE 8925 S MACKINAW AVE 10829 S BURLEY AVE 1028 E 127TH ST 10845 S BURLEY AVE 10829 S BURLEY AVE 10830 S BUFFALO AVE 8311 S BURLEY AVE 10536 S SORBORD ST 9610 S AVENUE M 10758 S TORRENCE AVE 8395 B SATIMORE AVE 10345 S HOMER AVE 10345 S HOMER AVE 10345 S AVENUE M 10758 S TORRENCE AVE 8940 S MACKINAW AVE 10345 S AVENUE L 10033 S COMMERCIAL AVE 10345 S AVENUE L 10700 S BURLEY AVE | Owned by City | RS-2 M1-2 RS-2 RS-2 RS-2 RS-2 C1-1 RS-2 RS-3 RS-2 RS-3 RS-2 RS-2 RS-2 RS-2 RS-3 RS-3 RS-3 RS-3 RS-3 RS-3 RS-2 RS-2 RS-2 RS-2 RS-2 RS-2 RS-2 RS-2 | 10 SOUTH CHICAGO 10 CALUMET HEIGHTS 10 EAST SIDE 10 SOUTH CHICAGO | Unverified Unverified Partially Verified Partially Verified Unverified | | |

| 21-32-209-013-0000 | 8535 S BURLEY AVE | Owned by City - | RT-4 | 10 SOUTH CHICAGO | Partially Verified | - |
|--------------------------------------------------------------------------------------------------------------------------------------------------------------------------------------------------------------------------------------|-----------------------------------------------------------------------------------------------------------------------------------------------------------------------------------------------------------------------------|-------------------------------------------------------------------------------------------------------------------------------------------------------------------------------------------------------------------------------------------------|---------------------------------------------------------------------------------|---------------------------------------------------------------------------------------------------------------------------------------------------------|--------------------------------------------------------------------------------------------------------------------------------------------------------|---------------------------------------|
| 26-30-301-060-0000 | 12625 S SAGINAW AVE | Owned by City - | RS-2 | 10 HEGEWISCH | Unverified | - |
| 21-32-205-020-0000 | 8453 S BURLEY AVE | Owned by City - | RT-4 | 10 SOUTH CHICAGO | Partially Verified | |
| 26-05-103-028-0000 | 8812 S MACKINAW AVE | Owned by City - | RS-2 | 10 SOUTH CHICAGO | Unverified | _ |
| 26-31-401-048-0000 | 13504 S BRAINARD AVE | Owned by City - | PMD 6 | 10 HEGEWISCH | Unverified | _ |
| 26-05-103-031-0000 | 8824 S MACKINAW AVE | Owned by City - | RS-2 | 10 SOUTH CHICAGO | Unverified | _ |
| 26-05-105-036-0000 | 8930 S MACKINAW AVE | Owned by City - | RS-2 | 10 SOUTH CHICAGO | Unverified | _ |
| 26-06-204-003-0000 | 8707 S HOUSTON AVE | Owned by City - | RS-3 | 10 SOUTH CHICAGO | Unverified | _ |
| 26-19-206-023-0000 | 11702 S BUFFALO AVE | Owned by City - | PMD 6 | 10 HEGEWISCH | Unverified | |
| | | | | | | |
| 26-18-211-020-0000 | 10849 S BURLEY AVE | Owned by City - | M1-2 | 10 EAST SIDE | Unverified | - |
| 26-30-306-012-0000 | 12645 S EXCHANGE AVE | Owned by City - | RS-2 | 10 SOUTH DEERING | Unverified | - |
| 25-13-206-046-0000 | 10754 S TORRENCE AVE | Owned by City - | C1-1 | 10 SOUTH DEERING | Unverified | - |
| 21-31-428-007-0000 | 8619 S BALTIMORE AVE | Owned by City - | RS-3 | 10 SOUTH CHICAGO | Unverified | - |
| 25-13-206-025-0000 | 10702 S TORRENCE AVE | Owned by City - | C1-1 | 10 SOUTH DEERING | Unverified | - |
| 26-18-211-023-0000 | 10857 S BURLEY AVE | Owned by City - | M1-2 | 10 EAST SIDE | Unverified | - |
| 26-05-310-024-0000 | 3600 E 96TH ST | Owned by City - | C1-2 | 10 EAST SIDE | Unverified | |
| 26-05-102-051-0000 | 3246 E 89TH ST | Owned by City - | RT-4 | 10 SOUTH CHICAGO | Partially Verified | _ |
| 26-07-164-006-0000 | 10110 S COMMERCIAL AVE | Owned by City - | RS-2 | 10 SOUTH DEERING | Unverified | _ |
| 26-06-419-029-0000 | 9329 S BALTIMORE AVE | Owned by City - | M2-2 | 10 SOUTH CHICAGO | Partially Verified | _ |
| 26-31-420-008-0000 | 13610 S AVENUE O | Owned by City - | M1-1 | 10 HEGEWISCH | Unverified | _ |
| 21-32-205-041-0000 | 8448 S BUFFALO AVE | Owned by City - | RT-4 | 10 SOUTH CHICAGO | Partially Verified | |
| 26-31-410-018-0000 | 13543 S BRANDON AVE | | B3-1 | 10 HEGEWISCH | Partially Verified | |
| | | Owned by City - | | | | |
| 26-18-206-011-0000 | 10727 S BUFFALO AVE | Owned by City - | RS-2 | 10 EAST SIDE | Unverified | - |
| 21-32-206-008-0000 | 8427 S BUFFALO AVE | Owned by City - | RT-4 | 10 SOUTH CHICAGO | Partially Verified | - |
| 26-18-211-006-0000 | 10811 S BURLEY AVE | Owned by City - | M1-2 | 10 EAST SIDE | Unverified | - |
| 21-32-205-019-0000 | 8449 S BURLEY AVE | Owned by City - | RT-4 | 10 SOUTH CHICAGO | Unverified | - |
| 26-08-107-033-0000 | 9948 S AVENUE M | Owned by City - | M1-1 | 10 EAST SIDE | Unverified | - |
| 26-06-413-034-0000 | 3216 E 93RD ST | Owned by City - | B2-2 | 10 SOUTH CHICAGO | Partially Verified | - |
| 26-06-413-037-0000 | 3222 E 93RD ST | Owned by City - | B2-2 | 10 SOUTH CHICAGO | Partially Verified | |
| 26-06-225-023-0000 | 9034 S BALTIMORE AVE | Owned by City - | RT-4 | 10 SOUTH CHICAGO | Unverified | - |
| 21-31-410-043-0000 | 8458 S ESCANABA AVE | Owned by City - | RS-3 | 10 SOUTH CHICAGO | Unverified | _ |
| 21-32-208-026-0000 | 8546 S BURLEY AVE | Owned by City - | RT-4 | 10 SOUTH CHICAGO | Unverified | _ |
| 21-32-200-036-0000 | 8336 S BURLEY AVE | Owned by City - | RT-4 | 10 SOUTH CHICAGO | Unverified | _ |
| | | Owned by City - | M1-2 | | Unverified | |
| 26-18-211-008-0000 | 10819 S BURLEY AVE | | RS-2 | 10 EAST SIDE | Unverified | |
| 26-05-109-024-0000 | 9020 S MACKINAW AVE | Owned by City - | | 10 SOUTH CHICAGO | | - |
| 21-32-208-012-0000 | 8512 S BURLEY AVE | Owned by City - | RT-4 | 10 SOUTH CHICAGO | Unverified | - |
| 26-05-100-038-0000 | 8740 S BUFFALO AVE | Owned by City - | RS-2 | 10 SOUTH CHICAGO | Unverified | - |
| 26-30-302-024-0000 | 12610 S MANISTEE AVE | Owned by City - | RS-2 | 10 HEGEWISCH | Unverified | - |
| 21-32-200-034-0000 | 8332 S BURLEY AVE | Owned by City - | RT-4 | 10 SOUTH CHICAGO | Partially Verified | - |
| 26-18-211-004-0000 | 10807 S BURLEY AVE | Owned by City - | M1-2 | 10 EAST SIDE | Unverified | - |
| 26-06-210-011-0000 | 8829 S COMMERCIAL AVE | Owned by City - | B1-2 | 10 SOUTH CHICAGO | Unverified | |
| 26-18-211-017-0000 | 10843 S BURLEY AVE | Owned by City - | M1-2 | 10 EAST SIDE | Unverified | _ |
| 26-05-100-013-0000 | 8737 S BURLEY AVE | Owned by City - | RT-4 | 10 SOUTH CHICAGO | Unverified | _ |
| 26-05-102-004-0000 | 8809 S BURLEY AVE | Owned by City - | RT-4 | 10 SOUTH CHICAGO | Unverified | _ |
| 26-18-211-003-0000 | 10805 S BURLEY AVE | Owned by City - | M1-2 | 10 EAST SIDE | Unverified | |
| 26-05-103-026-0000 | 8806 S MACKINAW AVE | Owned by City - | RS-2 | 10 SOUTH CHICAGO | Unverified | |
| | | | | | | |
| 26-18-211-021-0000 | 10851 S BURLEY AVE | Owned by City - | M1-2 | 10 EAST SIDE | Unverified | - |
| 26-19-206-025-0000 | 11708 S BUFFALO AVE | Owned by City - | PMD 6 | 10 HEGEWISCH | Unverified | - |
| 26-05-102-009-0000 | 8821 S BURLEY AVE | Owned by City - | RT-4 | 10 SOUTH CHICAGO | Partially Verified | - |
| 26-06-204-005-0000 | 8713 S HOUSTON AVE | Owned by City - | RS-3 | 10 SOUTH CHICAGO | Unverified | - |
| 26-18-211-010-0000 | 10823 S BURLEY AVE | Owned by City - | M1-2 | 10 EAST SIDE | Unverified | - |
| 26-05-102-048-0000 | 3236 E 89TH ST | Owned by City - | RT-4 | 10 SOUTH CHICAGO | Partially Verified | - |
| 21-31-423-039-0000 | 2846 E 87TH ST | Owned by City - | B3-2 | 10 SOUTH CHICAGO | Unverified | |
| 26-05-100-042-0000 | 8750 S BUFFALO AVE | Owned by City - | RS-2 | 10 SOUTH CHICAGO | Unverified | _ |
| 26-05-102-006-0000 | 8815 S BURLEY AVE | Owned by City - | RT-4 | 10 SOUTH CHICAGO | Unverified | _ |
| 26-05-108-036-0000 | 3240 E 91ST ST | Owned by City - | RS-2 | 10 SOUTH CHICAGO | Unverified | _ |
| 26-30-305-018-0000 | 12620 S EXCHANGE AVE | Owned by City - | RS-2 | 10 SOUTH DEERING | Unverified | |
| | 8508 S BUFFALO AVE | | | | | - |
| 21-32-209-027-0000 26-05-105-039-0000 | | Owned by City - | RT-4 | 10 SOUTH CHICAGO | Unverified | - |
| | 8938 S MACKINAW AVE | Owned by City - | RS-2 | 10 SOUTH CHICAGO | Unverified | |
| 20-09-106-004-0000 | 4807 S UNION AVE | Owned by City - | RS-3 | 11 NEW CITY | Verified | 2/28/1978 - |
| 17-29-407-006-0000 | 2538 S ARCHER AVE | Owned by City - | PMD 11 | 11 BRIDGEPORT | Unverified | - |
| 17-28-328-043-0000 | 3048 S LOWE AVE | Owned by City - | POS-2 | 11 BRIDGEPORT | Unverified | - |
| 20-05-101-028-0000 | 1439 W PERSHING RD | Owned by City - | PMD 8 | 11 NEW CITY | Unverified | - |
| 17-33-118-006-0000 | 3415 S HALSTED ST | Owned by City - | B1-2 | 11 BRIDGEPORT | Unverified | - |
| 20-09-100-044-0000 | 4701 S HALSTED ST | Owned by City - | B3-1 | 11 NEW CITY | Unverified | |
| 20-09-103-036-0000 | 728 W 48TH ST | Owned by City - | RS-3 | 11 NEW CITY | Unverified | |
| 17-29-407-007-0000 | 2534 S ARCHER AVE | Owned by City - | PMD 11 | 11 BRIDGEPORT | Unverified | _ |
| 17-29-407-008-0000 | 2532 S ARCHER AVE | Owned by City - | PMD 11 | 11 BRIDGEPORT | Unverified | _ |
| 17-34-404-088-0000 | 536 W 28TH ST | Owned by City - | RS-3 | 11 BRIDGEPORT | Unverified | _ |
| 17-32-404-026-0000 | 3518 S HALSTED ST | Owned by City Y | B3-3 | 11 BRIDGEPORT | Unverified | |
| 17-29-407-011-0000 | 2520 S ARCHER AVE | Owned by City - | PMD 11 | 11 BRIDGEPORT | Verified | 12/11/1987 - |
| 17-29-407-011-0000 | 2012 S CANALPORT AVE | Owned by City - | RT-4 | 11 LOWER WEST SIDE | Unverified | 12/11/150/ - |
| | 2500 S ARCHER AVE | Owned by City - | C1-2 | 11 BRIDGEPORT | Unverified | - |
| 17-29-407-015-0000 20-04-313-047-0000 | 4459 S UNION AVE | Owned by City - | RS-3 | 11 NEW CITY | Unverified | - |
| | | | | | | 2/40/4007 |
| 17-20-445-019-0000 | 2108 S HALSTED ST | Owned by City - | M1-2 | 11 LOWER WEST SIDE | Verified | 2/10/1987 - |
| 20-04-116-018-0000 | 442 W ROOT ST | Owned by City - | C1-5 | 11 NEW CITY | Unverified | - |
| 20-04-106-003-0000 | 4022 S EMERALD AVE | Owned by City - | PMD 8 | 11 NEW CITY | Unverified | |
| 20-05-200-081-0000 | 4150 S HALSTED ST | Owned by City Y | M2-3 | 11 NEW CITY | Verified | 2/17/2000 - |
| 17-33-100-017-0000 | 3153 S HALSTED ST | Owned by City - | B1-2 | 11 BRIDGEPORT | Unverified | - |
| 17-33-100-014-0000 | 3147 S HALSTED ST | Owned by City - | B1-2 | 11 BRIDGEPORT | Unverified | |
| 20-04-322-014-0000 | 531 W 45TH ST | Owned by City - | RS-3 | 11 NEW CITY | Unverified | - |
| 17-29-304-001-0000 | 1449 W FULLER ST | Owned by City - | POS-2 | 11 BRIDGEPORT | Unverified | |
| 17-32-223-040-0000 | 3410 S HALSTED ST | Owned by City - | B1-2 | 11 BRIDGEPORT | Unverified | _ |
| 17-29-407-012-0000 | 2516 S ARCHER AVE | Owned by City - | C1-2 | 11 BRIDGEPORT | Unverified | - |
| 20-04-100-014-0000 | 3901 S HALSTED ST | Owned by City - | M2-3 | 11 NEW CITY | Unverified | - |
| 17-33-304-002-0000 | 3535 S WALLACE ST | Owned by City - | RS-3 | 11 BRIDGEPORT | Partially Verified | - |
| 1, 33 30T 004 00UU | 3539 S WALLACE ST | | RS-3 | | | _ |
| 17-33-304-004 0000 | C SAMPINCE OF | Owned by City - Owned by City - | | 11 BRIDGEPORT | Partially Verified | |
| 17-33-304-004-0000 | | | RS-3 | 11 BRIDGEPORT | Unverified | - |
| 17-32-213-005-0000 | 3239 S MORGAN ST | | RS-3 | 11 NEW CITY | Unverified | - |
| 17-32-213-005-0000 20-04-320-001-0000 | 3239 S MORGAN ST 4501 S UNION AVE | Owned by City - | 86 - | | Unverified | - |
| 17-32-213-005-0000 20-04-320-001-0000 20-09-103-010-0000 | 3239 S MORGAN ST 4501 S UNION AVE 745 W 47TH PL | Owned by City - Owned by City - | RS-3 | 11 NEW CITY | | |
| 17-32-213-005-0000 20-04-320-001-0000 20-09-103-010-0000 20-04-122-007-0000 | 3239 S MORGAN ST 4501 S UNION AVE 745 W 47TH PL 441 W ROOT ST | Owned by City - Owned by City - Owned by City - | RS-3 | 11 FULLER PARK | Partially Verified | - |
| 17-32-213-005-0000 20-04-320-001-0000 20-09-103-010-0000 | 3239 S MORGAN ST 4501 S UNION AVE 745 W 47TH PL | Owned by City - Owned by City - | | | | |
| 17-32-213-005-0000 20-04-320-001-0000 20-09-103-010-0000 20-04-122-007-0000 | 3239 S MORGAN ST 4501 S UNION AVE 745 W 47TH PL 441 W ROOT ST | Owned by City - Owned by City - Owned by City - | RS-3 | 11 FULLER PARK | Partially Verified | |
| 17-32-213-005-0000 20-04-320-001-0000 20-09-103-010-0000 20-04-122-007-0000 17-29-407-014-0000 | 3239 S MORGAN ST 4501 S UNION AVE 745 W 47TH PL 441 W ROOT ST 2506 S ARCHER AVE | Owned by City - Owned by City - Owned by City - Owned by City - | RS-3 C1-2 | 11 FULLER PARK 11 BRIDGEPORT | Partially Verified Unverified | · · · · · · · · · · · · · · · · · · · |
| 17-32-213-005-0000 20-04-320-001-0000 20-09-103-010-0000 20-04-122-007-0000 17-29-407-014-0000 17-32-404-019-0000 | 3239 S MORGAN ST 4501 S UNION AVE 745 W 47TH PL 441 W ROOT ST 2506 S ARCHER AVE 3520 S HALSTED ST | Owned by City - | RS-3 C1-2 B3-3 | 11 FULLER PARK 11 BRIDGEPORT 11 BRIDGEPORT | Partially Verified Unverified Unverified | |
| 17-32-213-005-0000 20-04-320-001-0000 20-09-103-010-0000 20-04-122-007-0000 17-29-407-014-0000 17-32-404-019-0000 17-28-231-073-0000 | 3239 S MORGAN ST 4501 S UNION AVE 745 W 47TH PL 441 W ROOT ST 2506 S ARCHER AVE 3520 S HALSTED ST 2524 S WENTWORTH AVE | Owned by City - | RS-3 C1-2 B3-3 PD 81 | 11 FULLER PARK 11 BRIDGEPORT 11 BRIDGEPORT 11 ARMOUR SQUARE | Partially Verified Unverified Unverified Unverified | 10/4/2017 - |
| 17-32-213-005-0000 20-04-320-001-0000 20-09-103-010-0000 20-04-122-007-0000 17-29-407-014-0000 17-32-404-019-0000 17-28-231-073-0000 20-05-102-025-0000 20-05-104-005-0000 | 3239 S MORGAN ST 4501 S UNION AVE 745 W 47TH PL 441 W ROOT ST 2506 S ARCHER AVE 3520 S HALSTED ST 2524 S WENTWORTH AVE 4059 S PACKERS AVE 1530 W 415T ST | Owned by City - | RS-3 C1-2 B3-3 PD 81 PMD 8 PMD 8 | 11 FULLER PARK 11 BRIDGEPORT 11 BRIDGEPORT 11 ARMOUR SQUARE 11 NEW CITY 11 NEW CITY | Partially Verified Unverified Unverified Unverified Unverified Verified | |
| 17-32-213-005-0000 20-04-320-001-0000 20-09-103-010-0000 20-04-122-007-0000 17-29-407-014-0000 17-32-404-019-0000 17-28-231-073-0000 20-05-102-025-0000 20-05-104-006-0000 17-29-407-013-0000 | 3239 S MORGAN ST 4501 S UNION AVE 745 W 47TH PL 441 W ROOT ST 2506 S ARCHER AVE 3520 S HALSTED ST 2524 S WENTWORTH AVE 4059 S PACKERS AVE 1530 W 415T ST 2512 S ARCHER AVE | Owned by City - | RS-3 C1-2 B3-3 PD 81 PMD 8 PMD 8 C1-2 | 11 FULLER PARK 11 BRIDGEPORT 11 BRIDGEPORT 11 ARMOUR SQUARE 11 NEW CITY 11 NEW CITY 11 BRIDGEPORT | Partially Verified Unverified Unverified Unverified Unverified Verified Unverified | |
| 17-32-213-005-0000 20-04-320-001-0000 20-09-103-010-0000 20-04-122-007-0000 17-29-407-014-0000 17-32-404-019-0000 17-28-231-073-0000 20-05-102-025-0000 20-05-104-006-0000 17-29-407-013-0000 20-09-103-037-0000 | 3239 S MORGAN ST 4501 S UNION AVE 74S W 47TH PL 441 W ROOT ST 2506 S ARCHER AVE 3520 S HALSTED ST 2524 S WENTWORTH AVE 4059 S PACKERS AVE 1530 W 41ST ST 2512 S ARCHER AVE 724 W 48TH ST | Owned by City - | RS-3 C1-2 B3-3 PD 81 PMD 8 PMD 8 C1-2 RS-3 | 11 FULLER PARK 11 BRIDGEPORT 11 BRIDGEPORT 11 ARMOUR SQUARE 11 NEW CITY 11 NEW CITY 11 BRIDGEPORT 11 NEW CITY | Partially Verified Unverified Unverified Unverified Unverified Verified Unverified Unverified | |
| 17-32-213-005-0000 20-04-320-001-0000 20-04-122-007-0000 17-29-407-014-0000 17-32-404-019-0000 17-32-404-019-0000 17-28-231-073-0000 20-05-104-005-0000 17-29-407-013-0000 20-09-103-037-0000 17-33-322-044-0000 | 3239 S MORGAN ST 4501 S UNION AVE 745 W 47TH PL 441 W ROOT ST 2506 S ARCHER AVE 3520 S HALSTED ST 2524 S WENTWORTH AVE 4059 S PACKERS AVE 1530 W 41ST ST 2512 S ARCHER AVE 724 W 48TH ST 3856 S UNION AVE | Owned by City - | RS-3 C1-2 B3-3 PD 81 PMD 8 PMD 8 C1-2 RS-3 M1-2 | 11 FULLER PARK 11 BRIDGEPORT 11 BRIDGEPORT 11 ARMOUR SQUARE 11 NEW CITY 11 NEW CITY 11 BRIDGEPORT 11 NEW CITY 11 BRIDGEPORT | Partially Verified Unverified | |
| 17-32-213-005-0000 20-04-320-001-0000 20-09-103-010-0000 20-04-122-007-0000 17-29-407-014-0000 17-28-231-073-0000 20-05-102-025-0000 20-05-104-006-0000 17-29-407-013-0000 20-09-103-037-0000 17-33-3128-013-0000 17-33-118-013-0000 | 3239 S MORGAN ST 4501 S UNION AVE 745 W 47TH PL 441 W ROOT ST 2506 S ARCHER AVE 3520 S HALSTED ST 2524 S WENTWORTH AVE 4059 S PACKERS AVE 1530 W 41ST ST 2512 S ARCHER AVE 724 W 48TH ST 3856 S UNION AVE 3435 S HALSTED ST | Owned by City - | RS-3 C1-2 B3-3 PD 81 PMD 8 PMD 8 C1-2 RS-3 M1-2 B1-3 | 11 FULLER PARK 11 BRIDGEPORT 11 BRIDGEPORT 11 ARMOUR SQUARE 11 NEW CITY 11 NEW CITY 11 BRIDGEPORT 11 NEW CITY 11 BRIDGEPORT 11 BRIDGEPORT 11 BRIDGEPORT | Partially Verified Unverified Unverified Unverified Unverified Verified Unverified Unverified Partially Verified Unverified | |
| 17-32-213-005-0000 20-04-320-001-0000 20-04-122-007-0000 17-29-407-014-0000 17-32-404-019-0000 17-32-404-019-0000 17-28-231-073-0000 20-05-104-005-0000 17-29-407-013-0000 20-09-103-037-0000 17-33-322-044-0000 | 3239 S MORGAN ST 4501 S UNION AVE 745 W 47TH PL 441 W ROOT ST 2506 S ARCHER AVE 3520 S HALSTED ST 2524 S WENTWORTH AVE 4059 S PACKERS AVE 1530 W 41ST ST 2512 S ARCHER AVE 724 W 48TH ST 3856 S UNION AVE | Owned by City - | RS-3 C1-2 B3-3 PD 81 PMD 8 PMD 8 C1-2 RS-3 M1-2 | 11 FULLER PARK 11 BRIDGEPORT 11 BRIDGEPORT 11 ARMOUR SQUARE 11 NEW CITY 11 NEW CITY 11 BRIDGEPORT 11 NEW CITY 11 BRIDGEPORT | Partially Verified Unverified | |

| 17-32-208-006-0000 | 3102 S HALSTED ST | Owned by City - | B3-2 | 11 BRIDGEPORT | Unverified | - |
|---------------------------------------------------------------------------------------------------------------------------------------------------------------------------------------------------------------------------------------------------------------------------------------------------------------------------------------------------------------------------------------------------------------------------------------------------------------------------------------------------------------------------------------------------------------------------------------------------------------------------------------------------------------------------------------------------------------------------------------------------------------------------------------------------------------------------------------------------------------------------------------------------------------------------------------------------------------------------------------------------------------------------------------------------------------------------------------------------------------------------------------------------------------------------------------------------------------------------------------------------------------------------------------------------------------------------------------------------------------------------------------------------------------------------------------------------------------------------------------------------------------------------------------------------------------------------------------------------------------------------------------------------------------------------------------------------------------------------------------------------------------|--------------------------------------------------------------------------------------------------------------------------------------------------------------------------------------------------------------------------------------------------------------------------------------------------------------------------------------------------------------------------------------------------------------------------------------------------------------------------------------------------------------------------------------------------------------------------------------------------------------------------------------------------------------------------------------------------------------------------------------------------------------------------------------------------------------------------------------------------------------------------------------------------------------------------------------------------------------------------------------------------------------------------------------------------------------------------------------------------------------------------------------------------------------------------------------------------------------------------------------------------------------------------------------------------------------------------------------------------------------------------------------------------------------------------------------------------------------------------------------------------------------------------------------------------------------------------------------------------------------------------------------------------------------------------------------------------------------------------------------------------------------------------------------------------------------------------------------------------------------------------------------------------------------------------------------------------------------------------------------------------------------------------------------------------------------------------------------------------------------------------------|--------------------------------------------------------------------------------------------------------------------------------------------------------------------------------------------------------------------------------------------------------------------------------------------------------------------------------------------------------------------------------------------------------------------------------------------------------------------------------------------------------------------------------------------------------------------------------------------------------------------------------------------------------------------------------------------------------------------------------------------------------------------------------------------------------------------------------------------------------------------------------------------------------------------------------------------------------------------------------------------------------------------------------------------------------------------------------------------------------------------------------------------------------------------------------------------------------------------------------------------------------------------------------------------------------------------------------------------------------------------------------------------------------------------------------------------------------------------------------------------------------------------------------------------------------------------------------------------------------------------------------------------------------------------------------------------------------------------------------------------------------------------------------------------------------------------------------------------------------------------------------------------------------------------------------------------------------------------------------------------------------------------------------------------------------------------------------------------------------------------------------|---------------------------------------------------------------------------------------------|--------------------------------------------------------------------------------------------------------------------------------------------------------------------------------------------------------------------------------------------------------------------------------------------------------------------------------------------------------------------------------------------------------------------------------------------------------------------------------------------------------------------------------------------------------------------------------------------------------------------------------------------------------------------------------------------------------------------------------------------------------------------------------------------------------------------------------------------------------------------------------------------------------------------------------------------------------------------------------------------------------------------------------------------------------------------------------------------------------------------------------------------------------------------------------------------------------------------------------------------------------------------------------------------------------------------------------------------------------------------------------------------------------------------------------------------------------------------------------------------------------------------------------------------------------------------------------------------------------------------------------------------------------------------------------------------------------------------------------------------------------------------------------------------------------------------------------------------------------------------------------------------------------------------------------------------------------------------------------------------------------------------------------------------------------------------------------------------------------------------------------|-------------------------------------------------------------------------------------------------------------------------------------------------------------------------------------------------------------------------------------------------------------------------------------------------------------------------------------------------------------------------------------------------------------------------------------------------------------------------------------------------------------------------------------------------------------------------------------------------------------------------------------------------------------------------------------------------------------------------------------------------------------------------------------------------------------------------------------------------------------------|----------------------------------|
| 20-04-106-006-0000 | 4023 S HALSTED ST | Owned by City - | PMD 8 | 11 NEW CITY | Partially Verified | - |
| 20-09-103-035-0000 | 730 W 48TH ST | Owned by City - | RS-3 | 11 NEW CITY | Partially Verified | - |
| 20-04-115-031-0000 | 534 W ROOT ST | Owned by City - | RT-4 | 11 NEW CITY | Partially Verified | - |
| 20-05-200-105-0000 | 4512 S HALSTED ST | Owned by City - | PMD 8 | 11 NEW CITY | Partially Verified | - |
| 20-04-120-004-0000 | 615 W ROOT ST | Owned by City - | C1-5 | 11 NEW CITY | Partially Verified | - |
| 20-04-319-001-0000 | 4503 S HALSTED ST | Owned by City - | B3-2 | 11 NEW CITY | Partially Verified | - |
| 17-32-208-005-0000 | 3100 S HALSTED ST | Owned by City - | B3-2 | 11 BRIDGEPORT | Unverified | - |
| 20-09-105-003-0000 | 745 W 48TH ST | Owned by City - | RS-3 | 11 NEW CITY | Unverified | - |
| 17-32-208-007-0000 | 3106 S HALSTED ST | Owned by City - | B3-2 | 11 BRIDGEPORT | Unverified | - |
| 20-09-106-017-0000 | 633 W 48TH ST | Owned by City - | RS-3 | 11 NEW CITY | Partially Verified | - |
| 17-28-125-029-0000 | 3019 S LOWE AVE | Owned by City - | RS-3 | 11 BRIDGEPORT | Partially Verified | - |
| 20-04-106-007-0000 | 4010 S EMERALD AVE | Owned by City - | PMD 8 | 11 NEW CITY | Partially Verified | = = |
| 20-05-200-114-0000 | 4512 S HALSTED ST | Owned by City - | PMD 8 | 11 NEW CITY | Partially Verified | = = |
| 20-05-200-156-0000 | 4600 S HALSTED ST | Owned by City - | PMD 8 | 11 NEW CITY | Partially Verified | - |
| 17-33-322-043-0000 | 3854 S UNION AVE | Owned by City - | M1-2 | 11 BRIDGEPORT | Partially Verified | - |
| 20-09-103-044-0000 | 4748 S UNION AVE | Owned by City - | RS-3 | 11 NEW CITY | Partially Verified | - |
| 20-04-106-005-0000 | 4025 S HALSTED ST | Owned by City - | PMD 8 | 11 NEW CITY | Partially Verified | - |
| 20-09-101-049-0000 | 642 W 47TH PL | Owned by City - | RS-3 | 11 NEW CITY | Unverified | - |
| 20-05-200-095-0000 | 4512 S HALSTED ST | Owned by City - | PMD 8 | 11 NEW CITY | Partially Verified | - |
| 17-28-125-030-0000 | 3021 S LOWE AVE | Owned by City - | RS-3 | 11 BRIDGEPORT | Partially Verified | - |
| 20-04-319-002-0000 | 4506 S HALSTED ST | Owned by City - | PMD 8 | 11 NEW CITY | Partially Verified | - |
| 20-09-105-011-0000 | 725 W 48TH ST | Owned by City - | RS-3 | 11 NEW CITY | Partially Verified | - |
| 16-25-219-016-0000 | 2617 W LUTHER ST | Owned by City - | RT-4 | 12 SOUTH LAWNDALE | Unverified | - |
| 16-25-109-045-0000 | 2358 S WHIPPLE ST | Owned by City Y | RT-4 | 12 SOUTH LAWNDALE | Verified | 12/20/1905 - |
| 16-26-207-036-0000 | 2238 S KEDZIE AVE | Owned by City - | B3-2 | 12 SOUTH LAWNDALE | Partially Verified | - |
| 17-31-213-017-0000 | 3160 S ROBINSON ST | Owned by City - | POS-2 | 12 MCKINLEY PARK | Unverified | - |
| 17-31-216-019-0000 | 3400 S ARCHER AVE | Owned by City - | C2-2 | 12 MCKINLEY PARK | Unverified | - |
| 20-06-400-008-0000 | 1928 W 46TH ST | Owned by City - | C3-2 | 12 NEW CITY | Verified | 1/10/2008 - |
| 16-23-221-014-0000 | 2433 S CHRISTIANA AVE | Owned by City - | RT-4 | 12 SOUTH LAWNDALE | Partially Verified | - |
| 16-25-100-010-0000 | 2221 S KEDZIE AVE | Owned by City - | B3-2 | 12 SOUTH LAWNDALE | Partially Verified | - |
| 16-36-417-036-0000 | 2716 W 38TH ST | Owned by City - | RS-3 | 12 BRIGHTON PARK | Unverified | - |
| 20-06-100-122-0000 | 2001 W PERSHING RD | Owned by City Y | M2-3 | 12 NEW CITY | Verified | 12/15/1998 - |
| 16-24-413-017-0000 | 1920 S FAIRFIELD AVE | Owned by City - | RS-3 | 12 SOUTH LAWNDALE | Unverified | - |
| 16-25-128-013-0000 | 2831 W 25TH PL | Owned by City - | RT-4 | 12 SOUTH LAWNDALE | Verified | 3/15/1995 - |
| 16-25-219-014-0000 | 2623 W LUTHER ST | Owned by City - | RT-4 | 12 SOUTH LAWNDALE | Unverified | - |
| 16-26-228-004-0000 | 2509 S HOMAN AVE | Owned by City - | RT-4 | 12 SOUTH LAWNDALE | Unverified | - |
| 16-24-422-037-0000 | 2720 W CERMAK RD | Owned by City Y | B3-2 | 12 SOUTH LAWNDALE | Unverified | - |
| 16-25-219-015-0000 | 2621 W LUTHER ST | Owned by City - | RT-4 | 12 SOUTH LAWNDALE | Unverified | - |
| 17-31-213-016-0000 | 3158 S ROBINSON ST | Owned by City - | POS-2 | 12 MCKINLEY PARK | Unverified | - |
| 17-31-213-018-0000 | 3162 S ROBINSON ST | Owned by City - | POS-2 | 12 MCKINLEY PARK | Unverified | - |
| 16-25-106-032-0000 | 2866 W 23RD ST | Owned by City - | RT-4 | 12 SOUTH LAWNDALE | Unverified | |
| 16-25-213-037-0000 | 2622 W 24TH PL | Owned by City - | RT-4 | 12 SOUTH LAWNDALE | Unverified | |
| 16-25-219-020-0000 | 2609 W LUTHER ST | Owned by City - | RT-4 | 12 SOUTH LAWNDALE | Unverified | |
| 16-25-219-029-0000 | 2640 W 25TH ST | Owned by City - | RT-4 | 12 SOUTH LAWNDALE | Unverified | |
| 16-25-218-028-0000 | 2658 W LUTHER ST | Owned by City - | RT-4 | 12 SOUTH LAWNDALE | Unverified | - |
| 16-25-218-045-0000 | 2616 W LUTHER ST | Owned by City - | RT-4 | 12 SOUTH LAWNDALE | Unverified | - |
| 16-36-204-002-0000 | 2445 W 34TH PL | Owned by City - | RS-3 | 12 MCKINLEY PARK | Unverified | - |
| 16-36-315-024-0000 | | | M1-2 | | Verified | 1/25/1999 - |
| 10 30 313 024 0000 | 2900 W 38TH ST | Owned by City - | | 12 BRIGHTON PARK | | |
| 17-31-229-041-0000 | 1644 W 35TH ST | Owned by City - | RS-3 | 12 MCKINLEY PARK | Verified | 3/2/1995 - |
| | | | RS-3 POS-2 | | Verified Unverified | |
| 17-31-229-041-0000 17-31-213-014-0000 16-36-203-017-0000 | 1644 W 35TH ST 3154 S ROBINSON ST 2438 W 34TH PL | Owned by City - Owned by City - Owned by City - | RS-3 POS-2 RS-3 | 12 MCKINLEY PARK 12 MCKINLEY PARK 12 MCKINLEY PARK | Verified Unverified Partially Verified | |
| 17-31-229-041-0000 17-31-213-014-0000 16-36-203-017-0000 16-24-315-014-0000 | 1644 W 35TH ST 3154 S ROBINSON ST 2438 W 34TH PL 2860 W CERMAK RD | Owned by City - Owned by City - Owned by City - Owned by City - | RS-3 POS-2 RS-3 B3-2 | 12 MCKINLEY PARK 12 MCKINLEY PARK 12 MCKINLEY PARK 12 SOUTH LAWNDALE | Verified Unverified Partially Verified Unverified | 3/2/1995 - - - - |
| 17-31-229-041-0000 17-31-213-014-0000 16-36-203-017-0000 16-24-315-014-0000 19-22-108-012-0000 | 1644 W 35TH ST 3154 S ROBINSON ST 2438 W 34TH PL 2860 W CERMAK RD 6429 S CICERO AVE | Owned by City - | RS-3 POS-2 RS-3 B3-2 B1-1 | 12 MCKINLEY PARK 12 MCKINLEY PARK 12 MCKINLEY PARK 12 SOUTH LAWNDALE 13 CLEARING | Verified Unverified Partially Verified Unverified Verified | 3/2/1995 |
| 17-31-229-041-0000 17-31-213-014-0000 16-36-203-017-0000 16-24-315-014-0000 19-22-108-012-0000 19-22-108-043-0000 | 1644 W 35TH ST 3154 S ROBINSON ST 2438 W 34TH PL 2860 W CERMAK RD 6429 S CICERO AVE 6411 S CICERO AVE | Owned by City - | RS-3 POS-2 RS-3 B3-2 B1-1 B1-1 | 12 MCKINLEY PARK 12 MCKINLEY PARK 12 MCKINLEY PARK 12 SOUTH LAWNDALE 13 CLEARING 13 CLEARING | Verified Unverified Partially Verified Unverified Verified Verified | 3/2/1995 1/15/2009 - 1/15/2009 - |
| 17-31-229-041-0000 17-31-213-014-0000 16-36-203-017-0000 16-24-315-014-0000 19-22-108-012-0000 19-22-108-003-0000 19-22-108-008-0000 | 1644 W 35TH ST 3154 S ROBINSON ST 2438 W 34TH PL 2860 W CERMAK RD 6429 S CICERO AVE 6411 S CICERO AVE 6419 S CICERO AVE | Owned by City - | RS-3 POS-2 RS-3 B3-2 B1-1 B1-1 | 12 MCKINLEY PARK 12 MCKINLEY PARK 12 MCKINLEY PARK 12 SOUTH LAWNDALE 13 CLEARING 13 CLEARING 13 CLEARING | Verified Unverified Partially Verified Unverified Verified Verified Verified | 3/2/1995 |
| 17-31-229-041-0000 17-31-213-014-0000 16-36-203-017-0000 16-24-315-014-0000 19-22-108-012-0000 19-22-108-008-0000 19-22-108-008-0000 19-22-108-007-0000 | 1644 W 35TH ST 3154 S ROBINSON ST 2438 W 34TH PL 2860 W CERMAK RD 6429 S CICERO AVE 6411 S CICERO AVE 6419 S CICERO AVE 6417 S CICERO AVE | Owned by City - | RS-3 POS-2 RS-3 B3-2 B1-1 B1-1 B1-1 | 12 MCKINLEY PARK 12 MCKINLEY PARK 12 MCKINLEY PARK 12 SOUTH LAWNDALE 13 CLEARING 13 CLEARING 13 CLEARING 13 CLEARING | Verified Unverified Partially Verified Unverified Verified Verified Verified Verified | 3/2/1995 |
| 17-31-229-041-0000 17-31-213-011-0000 16-36-203-017-0000 16-24-315-014-0000 19-22-108-012-0000 19-22-108-043-0000 19-22-108-007-0000 19-22-108-007-0000 19-21-109-005-0000 | 1644 W 35TH ST 3154 S ROBINSON ST 2438 W 34TH PL 2860 W CERMAK RD 6429 S CICERO AVE 6411 S CICERO AVE 6419 S CICERO AVE 6417 S CICERO AVE 6411 S CICERO AVE 6411 S CENTRAL AVE | Owned by City | RS-3 POS-2 RS-3 B3-2 B1-1 B1-1 B1-1 B1-1 | 12 MCKINLEY PARK 12 MCKINLEY PARK 12 MCKINLEY PARK 12 SOUTH LAWNDALE 13 CLEARING 13 CLEARING 13 CLEARING 13 CLEARING 13 CLEARING 13 CLEARING | Verified Unverified Partially Verified Unverified Verified Verified Verified Verified Verified Partially Verified | 3/2/1995 |
| 17-31-229-041-0000 17-31-213-014-0000 16-36-203-017-0000 16-24-315-014-0000 19-22-108-012-0000 19-22-108-043-0000 19-22-108-007-0000 19-22-108-007-0000 19-22-108-007-0000 19-22-108-010-00000 | 1644 W 35TH ST 3154 S ROBINSON ST 2438 W 34TH PL 2860 W CERMAK RD 6429 S CICERO AVE 6411 S CICERO AVE 6419 S CICERO AVE 6417 S CICERO AVE 6417 S CICERO AVE 6417 S CICERO AVE 6411 S CENTRAL AVE 6425 S CICERO AVE | Owned by City | RS-3 POS-2 RS-3 B3-2 B1-1 B1-1 B1-1 B1-1 B1-1 | 12 MCKINLEY PARK 12 MCKINLEY PARK 12 MCKINLEY PARK 12 SOUTH LAWNDALE 13 CLEARING | Verified Unverified Partially Verified Unverified Verified Verified Verified Verified Verified Verified Verified Verified | 3/2/1995 |
| 17-31-229-041-0000 17-31-213-014-0000 16-36-203-017-0000 16-24-315-014-0000 19-22-108-012-0000 19-22-108-003-0000 19-22-108-0000 19-22-108-00000 19-22-108-012-0000 19-22-108-010-0000 19-22-108-010-0000 19-22-108-010-0000 | 1644 W 35TH ST 3154 S ROBINSON ST 2438 W 34TH PL 2860 W CERMAK RD 6429 S CICERO AVE 6411 S CICERO AVE 6417 S CICERO AVE 6417 S CICERO AVE 6417 S CICERO AVE 6418 S CICERO AVE 6413 S CICERO AVE 6413 S CICERO AVE | Owned by City | RS-3 POS-2 RS-3 B3-2 B1-1 B1-1 B1-1 B1-1 B1-1 B1-1 B1-1 | 12 MCKINLEY PARK 12 MCKINLEY PARK 12 MCKINLEY PARK 12 SOUTH LAWNDALE 13 CLEARING | Verified Unverified Partially Verified Unverified Verified | 3/2/1995 |
| 17-31-229-041-0000 17-31-213-014-0000 16-36-203-017-0000 16-24-315-014-0000 19-22-108-012-0000 19-22-108-0000 19-22-108-0000 19-22-108-0000 19-22-108-0000 19-22-108-010-0000 19-22-108-010-0000 19-22-108-013-0000 19-22-108-013-0000 | 1644 W 35TH ST 3154 S ROBINSON ST 2438 W 34TH PL 2860 W CERMAK RD 6429 S CICERO AVE 6411 S CICERO AVE 6419 S CICERO AVE 6419 S CICERO AVE 6417 S CICERO AVE 6415 CICERO AVE 6425 S CICERO AVE 6425 S CICERO AVE 6433 S CICERO AVE 5633 S CICERO AVE | Owned by City | RS-3 POS-2 RS-3 B3-2 B1-1 B1-1 B1-1 B1-1 B1-1 B1-1 B1-1 B1 | 12 MCKINLEY PARK 12 MCKINLEY PARK 12 MCKINLEY PARK 12 SOUTH LAWNDALE 13 CLEARING | Verified Unverified Partially Verified Unverified Verified Verified Verified Verified Verified Verified Verified Verified Unverified Unverified Unverified | 3/2/1995 |
| 17-31-229-041-0000 17-31-213-014-0000 16-36-203-017-0000 16-24-315-014-0000 19-22-108-012-0000 19-22-108-043-0000 19-22-108-009-0000 19-22-108-009-0000 19-22-108-019-0000 19-22-108-019-0000 19-22-108-019-0000 19-22-108-019-0000 19-22-108-019-0000 19-22-108-019-0000 | 1644 W 35TH ST 3154 S ROBINSON ST 2438 W 34TH PL 2860 W CERMAK RD 6429 S CICERO AVE 6411 S CICERO AVE 6419 S CICERO AVE 6417 S CICERO AVE 6417 S CICERO AVE 6413 S CENTRAL AVE 6425 S CICERO AVE 6433 S CICERO AVE 6433 S CICERO AVE 6436 S CICERO AVE 6437 S CICERO AVE 6437 S CICERO AVE | Owned by City | RS-3 POS-2 RS-3 B3-2 B1-1 B1-1 B1-1 B1-1 B1-1 B1-1 B1-1 B1 | 12 MCKINLEY PARK 12 MCKINLEY PARK 12 MCKINLEY PARK 12 SOUTH LAWNDALE 13 CLEARING | Verified Unverified Partially Verified Unverified Verified Unverified Unverified Verified | 3/2/1995 |
| 17-31-229-041-0000 17-31-213-014-0000 16-36-203-017-0000 16-24-315-014-0000 19-22-108-012-0000 19-22-108-003-0000 19-22-108-003-0000 19-22-108-005-0000 19-22-108-010-0000 19-22-108-010-0000 19-22-108-010-0000 19-22-108-010-0000 19-22-108-011-0000 19-22-203-041-0000 19-22-203-030-0000 | 1644 W 35TH ST 3154 S ROBINSON ST 2438 W 34TH PL 2860 W CERMAK RD 6429 S CICERO AVE 6411 S CICERO AVE 6413 S CICERO AVE 6413 S CICERO AVE 6418 C CICERO AVE 6425 S CICERO AVE 6433 S CICERO AVE 6436 S CICERO AVE 5616 W 63RD PL 6427 S CICERO AVE 5624 W 63RD PL | Owned by City | RS-3 POS-2 RS-3 B3-2 B1-1 B1-1 B1-1 B1-1 B1-1 B1-1 B1-1 B1 | 12 MCKINLEY PARK 12 MCKINLEY PARK 12 MCKINLEY PARK 12 SOUTH LAWNDALE 13 CLEARING | Verified Unverified Partially Verified Unverified Verified Verified Verified Verified Verified Verified Verified Verified Verified Unverified Unverified Unverified Unverified | 3/2/1995 |
| 17-31-229-041-0000 17-31-213-014-0000 16-36-203-017-0000 16-24-315-014-0000 19-22-108-012-0000 19-22-108-043-0000 19-22-108-0000 19-22-108-0000 19-22-108-0000 19-22-108-010-0000 19-22-108-010-0000 19-22-108-010-0000 19-22-108-010-0000 19-22-108-010-0000 19-22-108-010-0000 19-22-108-010-0000 19-22-108-010-0000 19-22-108-010-0000 | 1644 W 35TH ST 3154 S ROBINSON ST 2438 W 34TH PL 2860 W CERMAK RD 6429 S CICERO AVE 6411 S CICERO AVE 6411 S CICERO AVE 6417 S CICERO AVE 6417 S CICERO AVE 6417 S CICERO AVE 6418 CENTRAL AVE 6425 S CICERO AVE 6433 S CICERO AVE 5616 W 63RD PL 6427 S CICERO AVE 5624 W 63RD PL 6423 S CICERO AVE | Owned by City | RS-3 POS-2 RS-3 B3-2 B1-1 B1-1 B1-1 B1-1 B1-1 B1-1 B1-1 B1 | 12 MCKINLEY PARK 12 MCKINLEY PARK 12 MCKINLEY PARK 12 SOUTH LAWNDALE 13 CLEARING | Verified Unverified Partially Verified Unverified Verified Verified Verified Verified Verified Verified Verified Verified Unverified Unverified Unverified Unverified Unverified Verified | 3/2/1995 |
| 17-31-229-041-0000 17-31-213-014-0000 16-36-203-017-0000 16-24-315-014-0000 19-22-108-012-0000 19-22-108-043-0000 19-22-108-009-0000 19-22-108-009-0000 19-22-108-019-0000 19-22-108-019-0000 19-22-108-019-0000 19-22-108-019-0000 19-22-108-019-0000 19-22-108-019-0000 19-22-108-019-0000 19-22-108-019-0000 19-21-109-044-0000 | 1644 W 35TH ST 1154 S ROBINSON ST 2438 W 34TH PL 2860 W CERMAK RD 6429 S CICERO AVE 6411 S CICERO AVE 6419 S CICERO AVE 6417 S CICERO AVE 6417 S CICERO AVE 6413 S CENTRAL AVE 6425 S CICERO AVE 6433 S CICERO AVE 6433 S CICERO AVE 6436 W 63RD PL 6427 S CICERO AVE 5624 W 63RD PL 6423 S CICERO AVE 5621 S CICERO AVE 5631 S CICERO AVE | Owned by City | RS-3 POS-2 RS-3 B3-2 B1-1 B1-1 B1-1 B1-1 B1-1 B1-1 B1-1 B1 | 12 MCKINLEY PARK 12 MCKINLEY PARK 12 MCKINLEY PARK 12 SOUTH LAWNDALE 13 CLEARING | Verified Unverified Partially Verified Unverified Verified Unverified Unverified Unverified Unverified Unverified Unverified Unverified | 3/2/1995 |
| 17-31-229-041-0000 17-31-213-014-0000 16-36-203-017-0000 16-24-315-014-0000 19-22-108-012-0000 19-22-108-003-0000 19-22-108-005-0000 19-22-108-005-0000 19-22-108-010-0000 19-22-108-010-0000 19-22-108-010-0000 19-22-108-010-0000 19-22-108-011-0000 19-22-108-011-0000 19-22-108-011-0000 19-22-108-011-0000 19-22-108-011-0000 19-21-109-044-0000 19-17-100-026-0000 | 1644 W 35TH ST 3154 S ROBINSON ST 2438 W 34TH PL 2860 W CERMAK RD 6429 S CICERO AVE 6411 S CICERO AVE 6411 S CICERO AVE 6411 S CICERO AVE 6417 S CICERO AVE 6411 S CICERO AVE 6411 S CICERO AVE 6411 S CICERO AVE 6411 S CICERO AVE 6425 S CICERO AVE 6425 S CICERO AVE 6426 W 63RD PL 6427 S CICERO AVE 5614 W 63RD PL 6427 S CICERO AVE 5615 CICERO AVE 5615 S CICERO AVE 5615 S CICERO AVE | Owned by City | RS-3 POS-2 RS-3 83-2 81-1 81-1 81-1 81-1 81-1 81-1 81-1 81 | 12 MCKINLEY PARK 12 MCKINLEY PARK 12 MCKINLEY PARK 12 SOUTH LAWNDALE 13 CLEARING 13 CAPFIELD RIDGE 13 GARFIELD RIDGE | Verified Unverified Partially Verified Unverified Verified Verified Verified Verified Verified Verified Verified Verified Unverified Unverified Unverified Unverified Unverified Unverified Unverified Unverified Unverified | 3/2/1995 |
| 17-31-229-041-0000 17-31-213-014-0000 16-36-203-017-0000 16-24-315-014-0000 19-22-108-012-0000 19-22-108-043-0000 19-22-108-0000 19-22-108-0000 19-22-108-0000 19-22-108-010-0000 19-22-108-010-0000 19-22-108-010-0000 19-22-108-010-0000 19-22-108-010-0000 19-22-108-010-0000 19-21-108-010-0000 19-21-108-010-0000 19-21-108-00000 19-21-108-00000 19-21-108-00000 19-21-108-00000 19-21-109-044-0000 19-11-100-026-0000 19-20-203-031-0000 | 1644 W 35TH ST 3154 S ROBINSON ST 2438 W 34TH PL 2860 W CERMAK RD 6429 S CICERO AVE 6411 S CICERO AVE 6411 S CICERO AVE 6417 S CICERO AVE 6417 S CICERO AVE 6417 S CICERO AVE 6418 S CICERO AVE 6418 S CICERO AVE 6425 S CICERO AVE 6433 S CICERO AVE 5616 W 63RD PL 6427 S CICERO AVE 5624 W 63RD PL 6428 S CICERO AVE 5615 S CICERO AVE 5615 S CICERO AVE 5616 S CICERO AVE 5616 W 63RD PL | Owned by City | RS-3 POS-2 RS-3 B3-2 B1-1 B1-1 B1-1 B1-1 B1-1 B1-1 B1-1 B1 | 12 MCKINLEY PARK 12 MCKINLEY PARK 12 MCKINLEY PARK 12 SOUTH LAWNDALE 13 CLEARING 14 CLEARING 15 CARPIELD RIDGE 16 CLEARING 17 CLEARING 18 CARPIELD RIDGE 19 CLEARING | Verified Unverified Partially Verified Unverified Verified Verified Verified Verified Verified Verified Verified Verified Verified Unverified Unverified Unverified Unverified Unverified Unverified Unverified Unverified Unverified | 3/2/1995 |
| 17-31-229-041-0000 17-31-213-014-0000 16-36-203-017-0000 16-24-315-014-0000 19-22-108-012-0000 19-22-108-043-0000 19-22-108-007-0000 19-22-108-007-0000 19-22-108-010-0000 19-22-108-010-0000 19-22-108-010-0000 19-22-108-010-0000 19-22-108-010-0000 19-22-108-010-0000 19-20-03-030-00000 19-21-109-044-0000 19-17-100-026-00000 19-17-100-026-00000 19-17-100-031-00000 19-17-100-031-00000 | 1644 W 35TH ST 1154 S ROBINSON ST 2438 W 34TH PL 2860 W CERMAK RD 6429 S CICERO AVE 6411 S CICERO AVE 6419 S CICERO AVE 6419 S CICERO AVE 6417 S CICERO AVE 6417 S CICERO AVE 6413 S CENTRAL AVE 6425 S CICERO AVE 6433 S CICERO AVE 6433 S CICERO AVE 5616 W 63RD PL 6427 S CICERO AVE 5624 W 63RD PL 6423 S CICERO AVE 5633 S CICERO AVE 5633 S CICERO AVE 5633 S CICERO AVE 56436 W 63RD PL 6421 S CICERO AVE 5653 S NARRAGANSETT AVE 5650 W 63RD PL 6122 W 63RD PL | Owned by City | RS-3 POS-2 RS-3 B3-2 B1-1 B1-1 B1-1 B1-1 B1-1 B1-1 B1-1 B1 | 12 MCKINLEY PARK 12 MCKINLEY PARK 12 MCKINLEY PARK 12 SOUTH LAWNDALE 13 CLEARING | Verified Unverified Partially Verified Unverified Verified Unverified | 3/2/1995 |
| 17-31-229-041-0000 17-31-213-014-0000 16-36-203-017-0000 16-24-315-014-0000 19-22-108-012-0000 19-22-108-03-0000 19-22-108-005-0000 19-22-108-005-0000 19-22-108-010-0000 19-22-108-010-0000 19-22-108-010-0000 19-22-108-011-0000 19-22-108-011-0000 19-22-108-011-0000 19-22-108-011-0000 19-22-108-011-0000 19-21-109-044-0000 19-17-100-026-0000 19-19-19-19-19-044-0000 19-19-19-19-19-19-19-19-19-19-19-19-19-1 | 1644 W 35TH ST 3154 S ROBINSON ST 2438 W 34TH PL 2860 W CERMAK RD 6429 S CICERO AVE 6411 S CICERO AVE 6419 S CICERO AVE 6419 S CICERO AVE 6415 S CICERO AVE 6415 S CICERO AVE 6415 S CICERO AVE 6415 S CICERO AVE 6425 S CICERO AVE 6438 S CICERO AVE 5616 W 63RD PL 6427 S CICERO AVE 5624 W 63RD PL 6423 S CICERO AVE 5524 W 63RD PL 6423 S CICERO AVE 5531 S NARRAGANSETT AVE 5620 W 63RD PL 6122 W 60TH ST 4259 W 55TH ST | Owned by City | RS-3 POS-2 RS-3 B3-2 B1-1 B1-1 B1-1 B1-1 B1-1 B1-1 B1-1 B1 | 12 MCKINLEY PARK 12 MCKINLEY PARK 12 MCKINLEY PARK 12 SOUTH LAWNDALE 13 CLEARING 13 GARFIELD RIDGE 13 GARFIELD RIDGE 13 CLEARING 13 CLEARING 13 CLEARING 13 CLEARING | Verified Unverified Partially Verified Unverified Verified Verified Verified Verified Verified Verified Verified Verified Unverified | 3/2/1995 |
| 17-31-229-041-0000 17-31-213-014-0000 16-36-203-017-0000 16-24-315-014-0000 19-22-108-012-0000 19-22-108-043-0000 19-22-108-0000 19-22-108-0000 19-22-108-0000 19-22-108-010-0000 19-22-108-010-0000 19-22-108-010-0000 19-22-108-011-0000 19-22-108-011-0000 19-22-108-011-0000 19-21-108-011-0000 19-17-100-026-0000 19-17-100-026-0000 19-17-308-041-0000 19-17-308-041-0000 19-17-308-041-0000 19-17-308-041-0000 19-11-117-047-0000 | 1644 W 35TH ST 3154 S ROBINSON ST 2438 W 34TH PL 2860 W CERMAK RD 6429 S CICERO AVE 6419 S CICERO AVE 6419 S CICERO AVE 6419 S CICERO AVE 6417 S CICERO AVE 6417 S CICERO AVE 6418 S CICERO AVE 6418 S CICERO AVE 6418 S CICERO AVE 6418 S CICERO AVE 6438 S CICERO AVE 6438 S CICERO AVE 5616 W 63RD PL 6427 S CICERO AVE 5624 W 63RD PL 6428 S CICERO AVE 5601 S CICERO AVE 5601 S CICERO AVE 5601 S CICERO AVE 5601 S CICERO AVE 5602 W 63RD PL 6422 S CICERO AVE 5602 W 63RD PL 6122 W 60TH ST 4259 W 55TH ST 3717 W 49TH ST | Owned by City | RS-3 POS-2 RS-3 B3-2 B1-1 B1-1 B1-1 B1-1 B1-1 B1-1 B1-1 B1 | 12 MCKINLEY PARK 12 MCKINLEY PARK 12 MCKINLEY PARK 12 SOUTH LAWNDALE 13 CLEARING 13 WEST ELSDON 14 ARCHER HEIGHTS | Verified Unverified Partially Verified Unverified Verified Verified Verified Verified Verified Verified Verified Verified Verified Unverified Verified Unverified Verified Verified Verified Verified Verified Verified Verified Verified | 3/2/1995 |
| 17-31-229-041-0000 17-31-213-014-0000 16-36-203-017-0000 16-24-315-014-0000 19-22-108-042-0000 19-22-108-043-0000 19-22-108-043-0000 19-22-108-007-0000 19-22-108-007-0000 19-22-108-010-0000 19-22-108-010-0000 19-22-108-010-0000 19-22-108-010-0000 19-22-108-010-0000 19-20-203-030-0000 19-20-203-030-0000 19-15-109-044-0000 19-17-100-026-0000 19-17-308-041-0000 20-18-207-002-00000 19-11-117-047-00000 16-14-1106-001-00000 | 1644 W 35TH ST 1154 S ROBINSON ST 2438 W 34TH PL 2860 W CERMAK RD 6429 S CICERO AVE 6411 S CICERO AVE 6411 S CICERO AVE 6419 S CICERO AVE 6417 S CICERO AVE 6417 S CICERO AVE 6413 S CENTRAL AVE 6425 S CICERO AVE 6433 S CICERO AVE 6433 S CICERO AVE 5616 W 63RD PL 6427 S CICERO AVE 5624 W 63RD PL 6423 S CICERO AVE 5633 S NARRAGANSETT AVE 5620 W 63RD PL 6122 W 60TH ST 4259 W 55TH ST 3717 W 49TH ST 3953 S PULASKI RD | Owned by City | RS-3 POS-2 RS-3 B3-2 B1-1 B1-1 B1-1 B1-1 B1-1 B1-1 B1-1 B1 | 12 MCKINLEY PARK 12 MCKINLEY PARK 12 MCKINLEY PARK 12 SOUTH LAWNDALE 13 CLEARING 14 CLEARING 15 CLEARING 16 CLEARING 17 CLEARING 18 CLEARING 19 CLEARING 19 CLEARING 19 CLEARING 10 CLEARING 11 CLEARING 11 CLEARING 12 CLEARING 13 CLEARING 14 ARCHER HEIGHTS 14 ARCHER HEIGHTS | Verified Unverified Verified Unverified | 3/2/1995 |
| 17-31-229-041-0000 17-31-213-014-0000 16-36-203-017-0000 16-24-315-014-0000 19-22-108-012-0000 19-22-108-012-0000 19-22-108-007-0000 19-22-108-007-0000 19-22-108-007-0000 19-22-108-010-0000 19-22-108-010-0000 19-22-108-010-0000 19-22-108-010-0000 19-22-108-010-0000 19-22-108-010-0000 19-15-109-044-0000 19-15-109-044-0000 19-17-100-026-0000 19-17-308-041-0000 19-11-117-047-0000 19-11-117-047-0000 19-11-117-047-0000 19-11-117-047-0000 19-11-110-055-0000 | 1644 W 35TH ST 3154 S ROBINSON ST 2438 W 34TH PL 2860 W CERMAK RD 6429 S CICERO AVE 6411 S CICERO AVE 6411 S CICERO AVE 6411 S CICERO AVE 6411 S CICERO AVE 6415 S CICERO AVE 6415 S CICERO AVE 6415 S CICERO AVE 6425 S CICERO AVE 6433 S CICERO AVE 6433 S CICERO AVE 6433 S CICERO AVE 5616 W 63RD PL 6427 S CICERO AVE 5624 W 63RD PL 6423 S CICERO AVE 5620 W 63RD PL 6421 S CICERO AVE 5620 W 63RD PL 6422 S CICERO AVE 5610 W 63RD PL 6122 W 60TH ST 4259 W 55TH ST 3717 W 49TH ST 3953 S PULASKI RD 4712 S KEDZIE AVE | Owned by City | RS-3 POS-2 RS-3 B3-2 B1-1 B1-1 B1-1 B1-1 B1-1 B1-1 B1-1 B1 | 12 MCKINLEY PARK 12 MCKINLEY PARK 12 MCKINLEY PARK 12 SOUTH LAWNDALE 13 CLEARING 13 GARFIELD RIDGE 13 CLEARING 13 GARFIELD RIDGE 13 CLEARING 13 CLEARING 14 RACHER HEIGHTS 14 ARCHER HEIGHTS 14 BRIGHTON PARK | Verified Unverified Partially Verified Unverified Verified Verified Verified Verified Verified Verified Verified Verified Unverified Verified Unverified Unverified Unverified Unverified | 3/2/1995 |
| 17-31-229-041-0000 17-31-213-014-0000 16-36-203-017-0000 16-24-315-014-0000 19-22-108-042-0000 19-22-108-043-0000 19-22-108-043-0000 19-22-108-07-0000 19-22-108-07-0000 19-22-108-011-0000 19-22-108-011-0000 19-22-108-011-0000 19-22-108-011-0000 19-22-108-019-0000 19-15-109-044-0000 19-15-109-044-0000 19-17-100-026-0000 19-17-100-026-0000 19-17-100-026-0000 19-11-117-047-0000 19-11-117-047-0000 19-11-117-047-0000 19-11-117-047-0000 19-11-11-01-053-0000 19-11-215-002-0000 | 1644 W 35TH ST 3154 S ROBINSON ST 2438 W 34TH PL 2860 W CERMAK RD 6429 S CICERO AVE 6411 S CICERO AVE 6411 S CICERO AVE 6419 S CICERO AVE 6417 S CICERO AVE 6413 S CERTRAL AVE 6435 S CICERO AVE 6435 S CICERO AVE 6436 S CICERO AVE 6436 S CICERO AVE 5616 W 63RD PL 6427 S CICERO AVE 5624 W 63RD PL 6427 S CICERO AVE 5601 S CICERO AVE 5601 S CICERO AVE 5601 S CICERO AVE 5601 S CICERO AVE 5612 W 63RD PL 6423 S CICERO AVE 5624 W 63RD PL 6423 S CICERO AVE 5612 W 63RD PL 6423 S CICERO AVE 5613 S AVERAGANSETT AVE 5620 W 63RD PL 6122 W 60TH ST 4259 W 55TH ST 3171 W 49TH ST 3953 S PULASKI RD 4712 S KEDZIE AVE | Owned by City | RS-3 POS-2 RS-3 B3-2 B1-1 B1-1 B1-1 B1-1 B1-1 B1-1 B1-1 B1 | 12 MCKINLEY PARK 12 MCKINLEY PARK 12 MCKINLEY PARK 12 SOUTH LAWNDALE 13 CLEARING 14 GARFIELD RIDGE 15 GARFIELD RIDGE 16 GARFIELD RIDGE 17 CLEARING 18 CLEARING 19 CLEARING 19 CLEARING 10 CLEARING 10 CLEARING 11 WEST ELSDON 14 ARCHER HEIGHTS 14 ARCHER HEIGHTS 14 BRIGHTON PARK 14 GAGE PARK | Verified Unverified Partially Verified Unverified Verified Verified Verified Verified Verified Verified Verified Verified Verified Unverified | 3/2/1995 |
| 17-31-229-041-0000 17-31-213-014-0000 16-36-203-017-0000 16-24-315-014-0000 19-22-108-012-0000 19-22-108-043-0000 19-22-108-043-0000 19-22-108-007-0000 19-22-108-007-0000 19-22-108-010-0000 19-22-108-010-0000 19-22-108-011-0000 19-22-108-011-0000 19-22-108-011-0000 19-22-108-011-0000 19-22-108-011-0000 19-12-108-011-0000 19-17-100-026-0000 19-17-308-041-0000 19-17-308-041-0000 19-11-101-07-07-00000 19-11-11-010-05-00000 19-11-11-010-05-00000 19-11-11-010-05-00000 19-11-11-010-05-00000 19-11-11-010-05-00000 19-11-11-010-05-00000 19-11-211-05-000000 19-11-211-05-0000000 19-11-211-05-000000 19-11-211-010-0000001 | 1644 W 35TH ST 1154 S ROBINSON ST 2438 W 34TH PL 2860 W CERMAK RD 6429 S CICERO AVE 6411 S CICERO AVE 6411 S CICERO AVE 6419 S CICERO AVE 6417 S CICERO AVE 6417 S CICERO AVE 6413 S CERTRAL AVE 6425 S CICERO AVE 6433 S CICERO AVE 6433 S CICERO AVE 5638 D PL 6427 S CICERO AVE 5624 W 63RD PL 6425 S CICERO AVE 5601 S CICERO AVE 5612 W 63RD PL 6122 W 60TH ST 4259 W 55TH ST 31717 W 49TH ST 3953 S PULASKI RD 4712 S KEDZIE AVE 4915 S CAMPBELL AVE 4910 S WESTERN AVE | Owned by City | RS-3 POS-2 RS-3 B3-2 B1-1 B1-1 B1-1 B1-1 B1-1 B1-1 B1-1 B1 | 12 MCKINLEY PARK 12 MCKINLEY PARK 12 MCKINLEY PARK 12 SOUTH LAWNDALE 13 CLEARING 14 GARFIELD RIDGE 15 GARFIELD RIDGE 16 CLEARING 17 CLEARING 18 CLEARING 19 CLEARING 19 CLEARING 11 CLEARING 11 CLEARING 11 CLEARING 12 CLEARING 13 CLEARING 14 RECHER HEIGHTS 14 ARCHER HEIGHTS 15 REGHER PARK 16 GAGE PARK 17 MCKINGEY 18 PARK 18 GAGE PARK | Verified Unverified Verified Unverified | 3/2/1995 |
| 17-31-229-041-0000 17-31-213-014-0000 18-34-315-014-0000 18-24-315-014-0000 19-22-108-012-0000 19-22-108-03-0000 19-22-108-0000 19-22-108-0000 19-22-108-0000 19-22-108-010-0000 19-22-108-013-0000 19-22-108-013-0000 19-22-108-013-0000 19-22-108-013-0000 19-22-108-013-0000 19-22-108-013-0000 19-12-108-013-0000 19-17-100-026-0000 19-17-100-026-0000 19-17-100-026-0000 19-11-117-047-0000 19-11-117-047-0000 16-14-106-001-0000 19-11-215-002-0000 19-11-216-018-0000 19-11-216-018-0000 19-11-216-018-0000 | 1644 W 35TH ST 3154 S ROBINSON ST 2438 W 34TH PL 2860 W CERMAK RD 6429 S CICERO AVE 6411 S CICERO AVE 6411 S CICERO AVE 6411 S CICERO AVE 6417 S CICERO AVE 6417 S CICERO AVE 6418 C SCHRO AVE 6425 S CICERO AVE 6425 S CICERO AVE 6433 S CICERO AVE 6433 S CICERO AVE 6433 S CICERO AVE 5616 W 63RD PL 6427 S CICERO AVE 5624 W 63RD PL 6423 S CICERO AVE 5624 W 63RD PL 6520 W 63RD PL 6122 W 60TH ST 4259 W 55TH ST 3717 W 49TH ST 3953 S PULASKI RD 4712 S KEDZIE AVE 4917 S CAMPBELL AVE 4917 S CAMPBELL AVE 4910 S WESTERN AVE | Owned by City | RS-3 POS-2 RS-3 B3-2 B1-1 B1-1 B1-1 B1-1 B1-1 B1-1 B1-1 B1 | 12 MCKINLEY PARK 12 MCKINLEY PARK 12 MCKINLEY PARK 12 SOUTH LAWNDALE 13 CLEARING 14 GARFIELD RIDGE 15 CLEARING 16 CLEARING 17 CLEARING 18 CLEARING 19 CREARING 19 CREARING 19 CREARING 10 CLEARING 10 CLEARING 11 CLEARING 12 CLEARING 13 CLEARING 14 GACEPARK 14 GAGE PARK 15 GAGE PARK 16 GAGE PARK 16 GAGE PARK 16 GAGE PARK | Verified Unverified Partially Verified Unverified Verified Verified Verified Verified Verified Verified Verified Verified Unverified | 3/2/1995 |
| 17-31-229-041-0000 17-31-213-014-0000 16-36-203-017-0000 16-24-315-014-0000 19-22-108-043-0000 19-22-108-043-0000 19-22-108-043-0000 19-22-108-0000 19-22-108-0000 19-22-108-019-0000 19-22-108-019-0000 19-22-108-019-0000 19-22-108-019-0000 19-22-108-019-0000 19-22-108-019-0000 19-15-109-044-0000 19-17-100-026-0000 19-17-100-026-0000 19-17-308-041-0000 19-17-308-041-0000 19-11-117-047-0000 16-14-106-001-0000 19-11-215-002-0000 19-11-215-002-0000 19-11-215-002-0000 19-11-215-002-0000 19-11-215-002-0000 19-11-215-002-0000 19-11-215-002-0000 19-11-215-002-0000 19-11-215-019-0000 19-11-215-019-0000 19-11-215-019-0000 | 1644 W 35TH ST 1154 S ROBINSON ST 2438 W 34TH PL 2860 W CERMAK RD 6429 S CICERO AVE 6411 S CICERO AVE 6411 S CICERO AVE 6411 S CICERO AVE 6411 S CICERO AVE 6413 S CICERO AVE 6413 S CICERO AVE 6435 S CICERO AVE 6435 S CICERO AVE 6436 S CICERO AVE 6436 S CICERO AVE 6437 S CICERO AVE 5616 W 63RD PL 6427 S CICERO AVE 5624 W 63RD PL 6422 S CICERO AVE 5601 S CICERO AVE 5601 S CICERO AVE 5601 S CICERO AVE 5601 S CICERO AVE 5612 W 63RD PL 6422 S CICERO AVE 5613 S ANRRAGANSETT AVE 5620 W 63RD PL 6122 W 60TH ST 4259 W 55TH ST 3717 W 49TH ST 3953 S PULASKI RD 4712 S KEDZIE AVE 4910 S WESTERN AVE 4910 S WESTERN AVE 4910 S WESTERN AVE 4910 S CAMPBELL AVE | Owned by City | RS-3 POS-2 RS-3 B3-2 B1-1 B1-1 B1-1 B1-1 B1-1 B1-1 B1-1 B1 | 12 MCKINLEY PARK 12 MCKINLEY PARK 12 MCKINLEY PARK 12 SOUTH LAWNDALE 13 CLEARING 14 CLEARING 15 CLEARING 16 CLEARING 17 CLEARING 18 CLEARING 19 CLEARING 19 CLEARING 19 CLEARING 10 CLEARING 10 CLEARING 10 CLEARING 11 CLEARING 12 CLEARING 13 CLEARING 14 ARCHER HEIGHTS 15 ARCHER HEIGHTS 16 ARCHER HEIGHTS 17 BRIGHTON PARK 18 GAGE PARK | Verified Unverified Partially Verified Unverified Verified Verified Verified Verified Verified Verified Verified Verified Unverified Verified Unverified | 3/2/1995 |
| 17-31-229-041-0000 17-31-213-014-0000 16-36-203-017-0000 16-24-315-014-0000 19-22-108-043-0000 19-22-108-043-0000 19-22-108-009-0000 19-22-108-009-0000 19-22-108-009-0000 19-22-108-019-0000 19-22-108-019-0000 19-22-108-019-0000 19-22-108-019-0000 19-22-108-019-0000 19-22-108-019-0000 19-22-108-019-0000 19-12-108-019-0000 19-17-100-026-0000 19-17-308-041-0000 19-17-308-041-0000 19-11-117-047-0000 19-11-117-047-0000 19-11-215-001-0000 19-11-215-001-0000 19-12-216-018-0000 19-12-216-019-0000 19-12-216-019-0000 19-12-215-001-00000 19-11-215-001-00000 19-11-215-001-00000 19-11-215-001-00000 19-11-215-001-00000 19-11-215-001-00000 19-11-215-001-00000 19-11-215-001-00000 19-11-215-001-00000 | 1644 W 35TH ST 1154 S ROBINSON ST 2438 W 34TH PL 2860 W CERMAK RD 6429 S CICERO AVE 6411 S CICERO AVE 6411 S CICERO AVE 6411 S CICERO AVE 6417 S CICERO AVE 6417 S CICERO AVE 6413 S CICERO AVE 6413 S CICERO AVE 6433 S CICERO AVE 6433 S CICERO AVE 6433 S CICERO AVE 5616 W 63RD PL 6427 S CICERO AVE 5624 W 63RD PL 6423 S CICERO AVE 5633 S NARRAGANSETT AVE 5620 W 63RD PL 6122 W 60TH ST 4259 W 55TH ST 3171 W 49TH ST 3953 S PULASKI RD 4712 S KEDZIE AVE 4912 S WESTERN AVE 4912 S WESTERN AVE 4912 S WESTERN AVE 4915 S CAMPBELL AVE 5915 S CAMPBELL AVE 5915 CAMPBELL AVE 5929 S CICERO AVE | Owned by City | RS-3 POS-2 RS-3 B3-2 B1-1 B1-1 B1-1 B1-1 B1-1 B1-1 B1-1 B1 | 12 MCKINLEY PARK 12 MCKINLEY PARK 12 MCKINLEY PARK 12 SOUTH LAWNDALE 13 CLEARING 14 CLEARING 15 CLEARING 16 CLEARING 17 CLEARING 18 CLEARING 19 CLEARING 19 CLEARING 19 CLEARING 10 CLEARING 11 CLEARING 11 CLEARING 12 CLEARING 13 CLEARING 14 ARCHER HEIGHTS 14 BRIGHTON PARK 14 GAGE PARK 15 CLEARING 16 CLEARING 17 CLEARING 18 CLE | Verified Unverified Verified Unverified | 3/2/1995 |
| 17-31-229-041-0000 17-31-213-014-0000 18-34-315-014-0000 18-24-315-014-0000 19-22-108-012-0000 19-22-108-012-0000 19-22-108-0000 19-22-108-0000 19-22-108-0000 19-22-108-010-0000 19-22-108-013-0000 19-22-108-013-0000 19-22-108-013-0000 19-22-108-013-0000 19-22-108-013-0000 19-22-108-013-0000 19-12-108-013-0000 19-13-109-044-0000 19-13-109-044-0000 19-11-117-00-026-0000 19-117-100-026-0000 19-117-100-053-0000 19-117-100-0000 19-112-116-018-0000 19-112-216-018-0000 19-112-216-019-0000 19-112-216-019-0000 19-112-216-019-0000 19-112-215-001-00000 19-112-215-001-00000 19-11-215-001-00000 19-11-100-010-00000 19-11-100-010-00000 19-11-100-010-00000 19-11-100-010-00000 19-11-100-010-00000 19-11-100-010-00000 19-11-100-010-00000 | 1644 W 35TH ST 3154 S ROBINSON ST 2438 W 34TH PL 2860 W CERMAK RD 6429 S CICERO AVE 6411 S CICERO AVE 6411 S CICERO AVE 6417 S CICERO AVE 6417 S CICERO AVE 6417 S CICERO AVE 6418 CENTRAL AVE 6425 S CICERO AVE 6425 S CICERO AVE 6433 S CICERO AVE 6433 S CICERO AVE 5616 W 63RD PL 6427 S CICERO AVE 5624 W 63RD PL 6423 S CICERO AVE 5601 S CICERO AVE 5601 S CICERO AVE 5610 S CICERO AVE 5611 S CICERO AVE 5612 W 60TH ST 4259 W 55TH ST 3717 W 49TH ST 3953 S PULASKI RD 4712 S KEDZIE AVE 4917 S CAMPBELL AVE 4910 S WESTERN AVE 4912 S VESTERN AVE 4915 S CAMPBELL AVE 5229 S CICERO AVE | Owned by City | RS-3 POS-2 RS-3 B3-2 B1-1 B1-1 B1-1 B1-1 B1-1 B1-1 B1-1 B1 | 12 MCKINLEY PARK 12 MCKINLEY PARK 12 MCKINLEY PARK 12 SOUTH LAWNDALE 13 CLEARING 14 GARFIELD RIDGE 15 CLEARING 16 CLEARING 17 CLEARING 18 CLEARING 19 CREARING 19 CREARING 19 CREARING 10 CLEARING 10 CLEARING 11 CLEARING 12 CLEARING 13 CLEARING 14 GACHER HEIGHTS 14 ARCHER HEIGHTS 15 ARCHER HEIGHTS 16 ARCHER HEIGHTS 17 ARCHER HEIGHTS 18 BRIGHTON PARK 18 GAGE PARK | Verified Unverified Verified Unverified | 3/2/1995 |
| 17-31-229-041-0000 17-31-213-014-0000 16-36-203-017-0000 16-24-315-014-0000 19-22-108-042-0000 19-22-108-043-0000 19-22-108-043-0000 19-22-108-0000 19-22-108-0000 19-22-108-010-0000 19-22-108-010-0000 19-22-108-011-0000 19-22-108-011-0000 19-22-108-011-0000 19-22-108-019-0000 19-15-109-044-0000 19-15-109-044-0000 19-17-100-026-0000 19-17-100-026-0000 19-17-100-026-0000 19-11-117-047-0000 19-11-117-047-0000 19-11-215-002-0000 19-11-215-002-0000 19-11-215-002-0000 19-11-215-002-0000 19-11-216-019-0000 19-11-216-019-0000 19-11-216-019-0000 19-11-216-019-0000 19-11-216-019-0000 19-11-216-019-0000 19-11-216-019-0000 19-11-210-0130-010000 19-11-101-030-0000 19-11-101-030-0000 19-11-101-030-0000 19-11-101-030-0000 | 1644 W 35TH ST 1154 S ROBINSON ST 2438 W 34TH PL 2860 W CERMAK RD 6429 S CICERO AVE 6411 S CICERO AVE 6411 S CICERO AVE 6411 S CICERO AVE 6417 S CICERO AVE 6413 S CICERO AVE 6413 S CICERO AVE 6413 S CICERO AVE 6435 S CICERO AVE 6435 S CICERO AVE 6436 S CICERO AVE 5616 W 63RD PL 6427 S CICERO AVE 5624 W 63RD PL 6427 S CICERO AVE 5533 S NARRAGANSETT AVE 5601 S CICERO AVE 5531 S NARRAGANSETT AVE 5602 W 63RD PL 6122 W 60TH ST 4259 W 55TH ST 3717 W 49TH ST 3953 S PULASKI RD 4712 S KEDZIE AVE 4910 S WESTERN AVE 4910 S WESTERN AVE 4910 S WESTERN AVE 4911 S VESTERN AVE 4915 S CAMPBELL AVE 4915 S CAMPBELL AVE 4915 S CAMPBELL AVE 4915 S CICERO AVE 4844 S KEDZIE AVE 4844 S KEDZIE AVE | Owned by City | RS-3 POS-2 RS-3 B3-2 B1-1 B1-1 B1-1 B1-1 B1-1 B1-1 B1-1 B1 | 12 MCKINLEY PARK 12 MCKINLEY PARK 12 MCKINLEY PARK 12 SOUTH LAWNDALE 13 CLEARING 14 CLEARING 15 CLEARING 16 CLEARING 17 CLEARING 18 CLEARING 19 CLEARING 19 CLEARING 19 CLEARING 10 CLEARING 10 CLEARING 10 CLEARING 11 CLEARING 12 CLEARING 13 CLEARING 14 ARCHER HEIGHTS 15 ARCHER HEIGHTS 16 ARCHER HEIGHTS 17 BRIGHTON PARK 18 GAGE PARK 19 GAGE PARK 19 GAGE PARK 19 GAGE PARK 19 GARFIELD RIDGE 19 BRIGHTON PARK 10 GARFIELD RIDGE 19 BRIGHTON PARK 10 GARFIELD RIDGE 10 BRIGHTON PARK 10 GARFIELD RIDGE 10 BRIGHTON PARK 11 GARFIELD RIDGE 11 BRIGHTON PARK 11 GARFIELD RIDGE | Verified Unverified Partially Verified Unverified Verified Verified Verified Verified Verified Verified Verified Verified Unverified | 3/2/1995 |
| 17-31-229-041-0000 17-31-213-014-0000 16-36-203-017-0000 16-24-315-014-0000 19-22-108-042-0000 19-22-108-043-0000 19-22-108-043-0000 19-22-108-007-0000 19-22-108-007-0000 19-22-108-019-0000 19-22-108-019-0000 19-22-108-019-0000 19-22-108-019-0000 19-22-108-019-0000 19-22-108-019-0000 19-22-108-019-0000 19-12-108-019-0000 19-17-100-026-0000 19-17-308-041-0000 19-17-308-041-0000 19-11-201-053-0000 19-11-211-001-0000 19-11-211-010-0000 19-11-216-019-0000 19-11-216-019-0000 19-11-216-019-0000 19-11-216-019-0000 19-11-216-019-0000 19-11-216-019-0000 19-11-216-019-0000 19-11-216-019-0000 19-11-216-019-0000 19-11-216-019-0000 19-11-216-018-0000 19-11-216-018-0000 19-11-216-018-0000 19-11-216-018-0000 19-11-216-018-0000 19-11-216-018-0000 19-11-215-003-0000 | 1644 W 35TH ST 1154 S ROBINSON ST 2438 W 34TH PL 2860 W CERMAK RD 6429 S CICERO AVE 6411 S CICERO AVE 6411 S CICERO AVE 6411 S CICERO AVE 6417 S CICERO AVE 6417 S CICERO AVE 6413 S CICERO AVE 6413 S CICERO AVE 6433 S CICERO AVE 6433 S CICERO AVE 5638 PL 6427 S CICERO AVE 5616 W 63RD PL 6427 S CICERO AVE 5620 W 63RD PL 6423 S CICERO AVE 5621 S CICERO AVE 5621 S CICERO AVE 5638 T S CICERO AVE 5638 S NARRAGANSETT AVE 5620 W 63RD PL 6122 W 60TH ST 4259 W 55TH ST 3171 W 49TH ST 3953 S PULASKI RD 4712 S KEDZIE AVE 4912 S CAMPBELL AVE 4912 S VESTERN AVE 4912 S VESTERN AVE 4915 S CAMPBELL AVE 5229 S CICERO AVE 4844 S KEDZIE AVE 4844 S KEDZIE AVE 48263 W 45TH ST 4919 S CAMPBELL AVE | Owned by City | RS-3 POS-2 RS-3 B3-2 B1-1 B1-1 B1-1 B1-1 B1-1 B1-1 B1-1 B1 | 12 MCKINLEY PARK 12 MCKINLEY PARK 12 MCKINLEY PARK 12 SOUTH LAWNDALE 13 CLEARING 14 CLEARING 15 CLEARING 16 CLEARING 17 CLEARING 18 CLEARING 19 CLEARING 19 CLEARING 19 CLEARING 10 CLEARING 10 CLEARING 11 CLEARING 11 CLEARING 12 CLEARING 13 CLEARING 14 ARCHER HEIGHTS 14 ARCHER HEIGHTS 15 ARCHER HEIGHTS 16 GAGE PARK 17 GAGE PARK 18 GAGE PARK 19 GAGE PARK 19 GAGE PARK 19 GAGE PARK 10 GARFIELD RIDGE 10 BRIGHTON PARK 11 GAGE PARK 11 GAGFIELD RIDGE 12 BRIGHTON PARK 13 GAGE PARK 14 GAGE PARK 14 GAGFIELD RIDGE 14 BRIGHTON PARK 14 GAGFIELD RIDGE | Verified Unverified Verified Unverified | 3/2/1995 |
| 17-31-229-041-0000 17-31-213-014-0000 18-36-203-017-0000 16-24-315-014-0000 19-22-108-012-0000 19-22-108-013-0000 19-22-108-0000 19-22-108-0000 19-22-108-0000 19-22-108-0000 19-22-108-013-0000 19-22-108-013-0000 19-22-108-013-0000 19-22-108-013-0000 19-22-108-013-0000 19-22-108-013-0000 19-13-109-044-0000 19-13-109-044-0000 19-17-100-026-0000 19-17-100-026-0000 19-17-100-0000 19-11-215-013-0000 19-11-215-013-0000 19-11-215-013-0000 19-11-215-013-0000 19-11-215-013-0000 19-11-215-013-0000 19-11-215-013-0000 19-11-215-013-0000 19-11-215-013-0000 19-11-215-013-0000 19-11-215-013-0000 19-11-215-013-0000 19-11-215-013-0000 19-11-215-013-0000 19-11-215-013-0000 19-11-215-013-0000 19-11-215-013-0000 | 1644 W 35TH ST 1154 S ROBINSON ST 2438 W 34TH PL 2860 W CERMAK RD 6429 S CICERO AVE 6411 S CICERO AVE 6411 S CICERO AVE 6411 S CICERO AVE 6417 S CICERO AVE 6417 S CICERO AVE 6418 S CICERO AVE 6418 S CICERO AVE 6425 S CICERO AVE 6433 S CICERO AVE 6433 S CICERO AVE 5616 W 63RD PL 6427 S CICERO AVE 5624 W 63RD PL 6423 S CICERO AVE 5601 S CICERO AVE 5601 S CICERO AVE 5610 W 63RD PL 6122 W 60TH ST 4259 W 55TH ST 3717 W 49TH ST 3953 S PULASKI RD 4712 S KEDZIE AVE 4910 S WESTERN AVE 4911 S CAMPBELL AVE 4912 S WESTERN AVE 4915 S CAMPBELL AVE 4915 S CAMPBELL AVE 4941 S CAMPBELL AVE 4915 S CAMPBELL AVE 4941 S CAMPBELL AVE 4919 S CICERO AVE 4844 S KEDZIE AVE 4961 S CAMPBELL AVE 4919 S CAMPBELL AVE | Owned by City | RS-3 POS-2 RS-3 B3-2 B1-1 B1-1 B1-1 B1-1 B1-1 B1-1 B1-1 B1 | 12 MCKINLEY PARK 12 MCKINLEY PARK 12 MCKINLEY PARK 12 SOUTH LAWNDALE 13 CLEARING 14 CLEARING 15 CLEARING 16 CLEARING 17 CLEARING 18 CLEARING 19 CLEARING 19 CLEARING 19 CLEARING 10 CLEARING 10 CLEARING 10 CLEARING 11 CLEARING 12 CLEARING 13 CLEARING 14 CLEARING 15 CLEARING 16 CLEARING 17 CLEARING 18 CLEARING 18 CLEARING 19 CLEARING 19 CLEARING 10 CLEARING 10 CLEARING 10 CLEARING 11 CLEARING 12 CLEARING 14 GACE PARK 14 GAGE PARK 15 GAGE PARK 16 GAGE PARK 16 GAGE PARK 17 GAGE PARK 18 GAGE PARK 18 GAGE PARK 19 GAGE PARK 19 GAGE PARK 19 GAGE PARK 19 GAGE PARK 10 GAGE PARK 10 GAGE PARK 11 GAGE PARK | Verified Unverified Partially Verified Verified Verified Verified Verified Verified Verified Verified Verified Unverified | 3/2/1995 |
| 17-31-229-041-0000 17-31-213-014-0000 16-36-203-017-0000 16-24-315-014-0000 19-22-108-042-0000 19-22-108-043-0000 19-22-108-043-0000 19-22-108-047-0000 19-22-108-07-0000 19-22-108-011-0000 19-22-108-011-0000 19-22-108-011-0000 19-22-108-011-0000 19-22-108-019-0000 19-15-109-044-0000 19-15-109-044-0000 19-17-100-026-0000 19-17-100-026-0000 19-17-100-026-0000 19-11-117-047-0000 19-11-215-002-0000 19-11-117-047-0000 19-11-215-002-0000 19-11-215-002-0000 19-11-215-002-0000 19-11-216-019-0000 19-11-216-019-0000 19-11-216-019-0000 19-11-216-019-0000 19-11-216-019-0000 19-11-216-019-0000 19-11-216-019-0000 19-11-216-019-0000 19-11-216-019-0000 19-11-216-019-0000 19-11-216-019-0000 19-11-216-019-0000 19-11-216-019-0000 19-11-216-019-0000 19-11-215-019-0000 19-11-215-019-0000 19-11-215-019-0000 19-11-215-019-0000 19-11-215-019-0000 | 1644 W 35TH ST 1154 S ROBINSON ST 2438 W 34TH PL 2860 W CERMAK RD 6429 S CICERO AVE 6411 S CICERO AVE 6411 S CICERO AVE 6411 S CICERO AVE 6411 S CENTRAL AVE 6425 S CICERO AVE 6435 S CICERO AVE 6435 S CICERO AVE 6435 S CICERO AVE 6436 S CICERO AVE 6436 S CICERO AVE 6437 S CICERO AVE 5616 W 63RD PL 6427 S CICERO AVE 5624 W 63RD PL 6423 S CICERO AVE 5601 S CICERO AVE 5601 S CICERO AVE 5601 S CICERO AVE 5612 W 63RD PL 6122 W 60TH ST 4259 W 55TH ST 3717 W 49TH ST 3953 S PULASKI RD 4712 S KEDZIE AVE 4910 S WESTERN AVE 4910 S WESTERN AVE 4910 S VESTERN AVE 4912 S WESTERN AVE 4915 S CAMPBELL AVE 4913 S CAMPBELL AVE 4921 S CAMPBELL AVE 49403 W 45TH ST 4919 S CAMPBELL AVE 4920 S CAMPBELL AVE 4920 S CAMPBELL AVE 4921 S CAMPBELL AVE 4921 S CAMPBELL AVE 4922 S ARTESIAN AVE 4916 S WESTERN AVE | Owned by City | RS-3 POS-2 RS-3 B3-2 B1-1 B1-1 B1-1 B1-1 B1-1 B1-1 B1-1 B1 | 12 MCKINLEY PARK 12 MCKINLEY PARK 12 MCKINLEY PARK 12 SOUTH LAWNDALE 13 CLEARING 14 CLEARING 15 CLEARING 16 CLEARING 17 CLEARING 18 CLEARING 19 CLEARING 19 CLEARING 19 CLEARING 10 CLEARING 10 CLEARING 10 CLEARING 11 CLEARING 12 CLEARING 13 CLEARING 14 ARCHER HEIGHTS 15 REGISTON PARK 16 GAGE PARK 16 GAGE PARK 17 GAGE PARK 18 GARFIELD RIDGE 18 BRIGHTON PARK 18 GAGE PARK 19 GAGE PARK 19 GAGE PARK 19 GAGE PARK 19 GAGE PARK 10 GAGE PARK 10 GAGE PARK 11 GAGE PARK 11 GAGE PARK 12 GAGE PARK 13 GAGE PARK 14 GAGE PARK 14 GAGE PARK 15 GAGE PARK 16 GAGE PARK 17 GAGE PARK 18 GAGE PARK | Verified Unverified Partially Verified Unverified Verified Verified Verified Verified Verified Verified Verified Verified Verified Unverified | 3/2/1995 |
| 17-31-229-041-0000 17-31-213-014-0000 17-31-213-014-0000 16-34-315-014-0000 19-22-108-012-0000 19-22-108-012-0000 19-22-108-007-0000 19-22-108-007-0000 19-22-108-007-0000 19-22-108-010-0000 19-22-108-013-0000 19-22-108-013-0000 19-22-108-013-0000 19-22-108-013-0000 19-22-108-013-0000 19-22-108-011-0000 19-22-108-011-0000 19-17-100-026-0000 19-17-100-026-0000 19-11-117-047-0000 19-11-215-010-0000 19-11-215-010-0000 19-11-215-010-0000 19-11-215-010-0000 19-11-215-010-0000 19-11-215-010-0000 19-11-215-010-0000 19-11-215-010-0000 19-11-215-010-0000 19-11-215-010-0000 19-11-215-010-0000 19-11-215-010-0000 19-11-215-010-0000 19-11-215-010-0000 19-11-215-010-0000 19-11-215-010-0000 19-11-215-010-0000 19-11-215-010-0000 19-11-215-010-0000 19-11-215-010-0000 19-11-215-010-0000 19-11-215-010-0000 19-11-215-010-0000 19-11-215-010-0000 19-11-215-010-0000 | 1644 W 35TH ST 3154 S ROBINSON ST 2438 W 34TH PL 2860 W CERMAK RD 6429 S CICERO AVE 6411 S CICERO AVE 6415 S CICERO AVE 6415 S CICERO AVE 6425 S CICERO AVE 6425 S CICERO AVE 6433 S CICERO AVE 6433 S CICERO AVE 5616 W 63RD PL 6427 S CICERO AVE 5624 W 63RD PL 6423 S CICERO AVE 5524 W 63RD PL 6423 S CICERO AVE 5620 W 63RD PL 6122 W 60TH ST 4259 W 55TH ST 3717 W 49TH ST 3953 S PLUASKI RD 4712 S KEDZIE AVE 4917 S CAMPBELL AVE 4915 S CAMPBELL AVE 4915 S WESTERN AVE 4916 S WESTERN AVE 494263 W 45TH ST 4919 S CAMPBELL AVE 4922 S ARTESIAN AVE 4921 S WESTERN AVE 4925 ASTESIAN AVE 4921 S WESTERN AVE 4926 S CAMPBELL AVE 4921 S WESTERN AVE 4922 S ARTESIAN AVE 4921 S WESTERN AVE 4921 S WESTERN AVE 4922 S ARTESIAN AVE 4921 S WESTERN AVE 4922 S ARTESIAN AVE 4921 S WESTERN AVE 4922 S ARTESIAN AVE 4921 S WESTERN AVE 4921 S WESTERN AVE | Owned by City | RS-3 POS-2 RS-3 B3-2 B1-1 B1-1 B1-1 B1-1 B1-1 B1-1 B1-1 B1 | 12 MCKINLEY PARK 12 MCKINLEY PARK 12 MCKINLEY PARK 12 SOUTH LAWNDALE 13 CLEARING 14 CLEARING 15 CLEARING 16 CLEARING 17 CLEARING 18 CLEARING 19 CLEARING 19 CLEARING 19 CLEARING 10 CLEARING 10 CLEARING 10 CLEARING 11 CLEARING 11 CLEARING 12 CLEARING 13 WEST ELSDON 14 ARCHER HEIGHTS 14 ARCHER HEIGHTS 14 BRIGHTON PARK 14 GAGE PARK 14 BBIGHTON PARK | Verified Unverified Verified Unverified Verified Unverified | 3/2/1995 |
| 17-31-229-041-0000 17-31-213-014-0000 18-36-203-017-0000 16-24-315-014-0000 19-22-108-012-0000 19-22-108-012-0000 19-22-108-0000 19-22-108-0000 19-22-108-0000 19-22-108-0000 19-22-108-013-0000 19-22-108-013-0000 19-22-108-013-0000 19-22-108-013-0000 19-22-108-013-0000 19-22-108-013-0000 19-22-108-013-0000 19-13-109-044-0000 19-13-109-044-0000 19-17-100-026-0000 19-17-100-026-0000 19-17-100-0000 19-11-117-047-0000 16-14-106-001-0000 19-11-215-013-0000 19-12-216-019-0000 19-12-216-019-0000 19-12-215-010000 19-12-215-010000 19-12-215-010000 19-12-215-010000 19-12-215-010000 19-12-215-010000 19-12-215-010000 19-12-215-010000 19-12-215-010000 19-12-215-010000 19-12-215-010000 19-12-215-010000 19-12-215-010000 19-12-215-010000 19-12-215-010000 19-12-215-010000 | 1644 W 35TH ST 1154 S ROBINSON ST 2438 W 34TH PL 2860 W CERMAK RD 6429 S CICERO AVE 6411 S CICERO AVE 6411 S CICERO AVE 6411 S CICERO AVE 6411 S CICERO AVE 6415 S CICERO AVE 6415 S CICERO AVE 6415 S CICERO AVE 6425 S CICERO AVE 6436 S CICERO AVE 6436 S CICERO AVE 6437 S CICERO AVE 6438 S CICERO AVE 65016 W 63RD PL 6427 S CICERO AVE 5601 S CICERO AVE 5614 W 63RD PL 6122 W 60TH ST 4259 W 55TH ST 3717 W 49TH ST 3953 S PULASKI RD 4712 S KEDZIE AVE 4910 S WESTERN AVE 4910 S WESTERN AVE 4915 S CAMPBELL AVE 4915 S CAMPBELL AVE 4915 S CAMPBELL AVE 4919 S CICERO AVE 4844 S KEDZIE AVE 4961 S CAMPBELL AVE 4961 S VESTERN AVE 4961 S WESTERN AVE 4961 S WESTERN AVE | Owned by City | RS-3 POS-2 RS-3 B3-2 B1-1 B1-1 B1-1 B1-1 B1-1 B1-1 B1-1 B1 | 12 MCKINLEY PARK 12 MCKINLEY PARK 12 MCKINLEY PARK 12 SOUTH LAWNDALE 13 CLEARING 14 CLEARING 15 CLEARING 16 CLEARING 17 CLEARING 18 CLEARING 19 CLEARING 19 CLEARING 19 CLEARING 19 CLEARING 10 CLEARING 10 CLEARING 10 CLEARING 10 CLEARING 11 CLEARING 12 CLEARING 13 CLEARING 14 ARCHER HEIGHTS 15 ARCHER HEIGHTS 16 ARCHER HEIGHTS 16 ARCHER HEIGHTS 17 BRIGHTON PARK 18 GAGE PARK 19 GAGE PARK 19 GAGE PARK 19 GAGE PARK 10 GAGE PARK 11 GAGE PARK 11 GAGE PARK 12 GAGE PARK 13 GAGE PARK 14 GAGE PARK 15 GAGE PARK 16 GAGE PARK 17 GAGE PARK 18 BRIGHTON PARK | Verified Unverified Verified Unverified | 3/2/1995 |
| 17-31-229-041-0000 17-31-213-014-0000 16-36-203-017-0000 16-24-315-014-0000 19-22-108-042-0000 19-22-108-043-0000 19-22-108-043-0000 19-22-108-043-0000 19-22-108-005-0000 19-22-108-011-0000 19-22-108-011-0000 19-22-108-011-0000 19-22-108-011-0000 19-22-108-011-0000 19-22-108-019-0000 19-15-109-044-0000 19-17-100-026-0000 19-17-100-026-0000 19-17-100-026-0000 19-17-100-0000 19-11-101-0000 19-11-101-0000 19-11-101-0000 19-11-101-0000 19-11-11-01-053-0000 19-11-216-019-0000 19-11-216-019-0000 19-11-216-019-0000 19-11-216-019-0000 19-11-216-019-0000 19-11-216-019-0000 19-11-216-019-0000 19-11-216-019-0000 19-11-215-001-0000 19-11-216-019-0000 19-11-216-019-0000 19-11-216-019-0000 19-11-216-019-0000 19-11-216-019-0000 19-11-216-019-0000 19-11-216-019-0000 19-11-216-019-0000 19-11-216-019-0000 19-11-216-019-0000 19-11-216-019-0000 19-11-216-019-0000 19-11-216-019-0000 | 1644 W 35TH ST 1154 S ROBINSON ST 2438 W 34TH PL 2860 W CERMAK RD 6429 S CICERO AVE 6411 S CICERO AVE 6411 S CICERO AVE 6411 S CICERO AVE 6417 S CICERO AVE 6417 S CICERO AVE 6413 S CICERO AVE 6413 S CICERO AVE 6435 S CICERO AVE 6435 S CICERO AVE 6436 S CICERO AVE 6436 W 63RD PL 6427 S CICERO AVE 5616 W 63RD PL 6427 S CICERO AVE 5624 W 63RD PL 6423 S CICERO AVE 5633 S NARRAGANSETT AVE 5601 S CICERO AVE 5533 S NARRAGANSETT AVE 5602 W 63RD PL 6122 W 60TH ST 4259 W 55TH ST 3717 W 49TH ST 3953 S PULASKI RD 4712 S KEDZIE AVE 4910 S WESTERN AVE 4910 S WESTERN AVE 4912 S WESTERN AVE 4912 S WESTERN AVE 4912 S CICERO AVE 4844 S KEDZIE AVE 4922 S ARTESIAN AVE 4916 S WESTERN AVE 4916 S WESTERN AVE 4916 S WESTERN AVE 4916 S WESTERN AVE | Owned by City | RS-3 POS-2 RS-3 B3-2 B1-1 B1-1 B1-1 B1-1 B1-1 B1-1 B1-1 B1 | 12 MCKINLEY PARK 12 MCKINLEY PARK 12 MCKINLEY PARK 12 SOUTH LAWNDALE 13 CLEARING 14 CLEARING 15 CLEARING 16 CLEARING 17 CLEARING 18 CLEARING 19 CLEARING 19 CLEARING 19 CLEARING 10 CLEARING 10 CLEARING 10 CLEARING 11 CLEARING 12 CLEARING 13 CLEARING 14 ARCHER HEIGHTS 15 CLEARING 16 CLEARING 17 CLEARING 18 CLEARING 19 CLEARING 19 CLEARING 10 CLEARING 10 CLEARING 10 CLEARING 11 CLEARING 11 CLEARING 12 CLEARING 13 CLEARING 14 ARCHER HEIGHTS 15 CREATING 16 ARCHER HEIGHTS 16 AGGE PARK 17 CAGE PARK 18 GAGE PARK 19 CAGE PARK 19 CA | Verified Unverified Partially Verified Unverified Verified Verified Verified Verified Verified Verified Verified Verified Verified Unverified | 3/2/1995 |
| 17-31-229-041-0000 17-31-213-014-0000 17-31-213-014-0000 18-34-315-014-0000 19-22-108-012-0000 19-22-108-012-0000 19-22-108-007-0000 19-22-108-007-0000 19-22-108-007-0000 19-22-108-010-0000 19-22-108-013-0000 19-22-108-013-0000 19-22-108-013-0000 19-22-108-013-0000 19-22-108-013-0000 19-22-108-013-0000 19-13-109-044-0000 19-13-109-044-0000 19-11-117-047-0000 19-11-117-047-0000 19-11-215-002-0000 19-11-215-002-0000 19-12-215-001-0000 19-12-215-001-0000 19-12-215-001-0000 19-12-215-001-0000 19-12-215-001-0000 19-12-215-001-0000 19-12-215-001-0000 19-12-215-001-0000 19-12-215-001-0000 19-12-215-001-0000 19-12-215-001-0000 19-12-215-001-0000 19-12-215-001-0000 19-12-215-001-0000 19-12-215-001-0000 19-12-215-001-0000 19-12-215-001-0000 19-12-215-001-0000 19-12-215-001-0000 19-12-216-001-0000 19-12-216-001-0000 19-12-216-001-0000 19-12-216-001-0000 19-12-216-001-0000 19-12-216-001-0000 19-12-216-001-0000 19-12-216-001-0000 19-12-216-001-0000 19-12-216-001-0000 19-12-216-001-0000 19-12-216-001-0000 | 1644 W 35TH ST 3154 S ROBINSON ST 2438 W 34TH PL 2860 W CERMAK RD 6429 S CICERO AVE 6411 S CICERO AVE 6411 S CICERO AVE 6411 S CICERO AVE 6417 S CICERO AVE 6417 S CICERO AVE 6418 S CICERO AVE 6418 S CICERO AVE 6425 S CICERO AVE 6425 S CICERO AVE 6433 S CICERO AVE 6433 S CICERO AVE 65616 W 63RD PL 6427 S CICERO AVE 5601 S CICERO AVE 5602 W 63RD PL 6122 W 60TH ST 3417 W 49TH ST 3973 S PULASKI RD 4712 S KEDZIE AVE 4917 S CAMPBELL AVE 4915 S CAMPBELL AVE 4915 S WESTERN AVE 4915 S WESTERN AVE 4918 S CAMPBELL AVE 4925 S CAFERO AVE 4844 S KEDZIE AVE 4919 S CAMPBELL AVE 4919 S CAMPBELL AVE 4919 S CAMPBELL AVE 4919 S CAMPBELL AVE 4925 S ARTESIAN AVE 4919 S CAMPBELL AVE 4925 S ARTESIAN AVE 4918 S WESTERN AVE | Owned by City | RS-3 POS-2 RS-3 B3-2 B1-1 B1-1 B1-1 B1-1 B1-1 B1-1 B1-1 B1 | 12 MCKINLEY PARK 12 MCKINLEY PARK 12 MCKINLEY PARK 12 SOUTH LAWNDALE 13 CLEARING 14 CLEARING 15 CLEARING 16 CLEARING 17 CLEARING 18 CLEARING 19 CLEARING 19 CLEARING 19 CLEARING 10 CLEARING 10 CLEARING 10 CLEARING 11 CLEARING 11 CLEARING 12 CLEARING 13 CLEARING 14 GACHER HEIGHTS 14 ARCHER HEIGHTS 15 ARCHER HEIGHTS 16 GAGE PARK 16 GAGE PARK 16 GAGE PARK 16 GAGE PARK 17 GAGE PARK 18 GAGE PARK 18 GAGE PARK 19 GAGE PARK 19 GAGE PARK 19 GAGE PARK 10 GAGE PARK 11 GAGE PARK 12 GAGE PARK 13 GAGE PARK 14 GAGE PARK 14 GAGE PARK 15 GAGE PARK 16 GAGE PARK 17 GAGE PARK 18 GAGE PARK 18 GAGE PARK 19 GAGE P | Verified Unverified Verified Unverified | 3/2/1995 |
| 17-31-229-041-0000 17-31-213-014-0000 18-36-203-017-0000 16-34-315-014-0000 19-22-108-012-0000 19-22-108-013-0000 19-22-108-0000 19-22-108-0000 19-22-108-0000 19-22-108-0000 19-22-108-013-0000 19-22-108-013-0000 19-22-108-013-0000 19-22-108-013-0000 19-22-108-013-0000 19-22-108-013-0000 19-22-108-013-0000 19-13-109-044-0000 19-13-109-044-0000 19-17-100-026-0000 19-17-100-026-0000 19-11-117-047-0000 16-14-106-001-0000 19-11-215-013-0000 19-12-215-010-0000 19-12-215-010-0000 19-12-215-010-0000 19-12-215-010-0000 19-12-215-010-0000 19-12-215-010-0000 19-12-215-010-0000 19-12-215-010-0000 19-12-215-010-0000 19-12-215-010-0000 19-12-215-010-0000 19-12-215-010-0000 19-12-215-010-0000 19-12-215-010-0000 19-12-215-010-0000 19-12-215-010-0000 19-12-215-010-0000 19-12-215-010-0000 19-12-215-010-0000 19-12-215-010-0000 19-12-215-010-0000 19-12-215-010-0000 19-12-215-010-0000 19-12-215-010-0000 | 1644 W 35TH ST 1154 S ROBINSON ST 2438 W 34TH PL 2860 W CERMAK RD 6429 S CICERO AVE 6411 S CICERO AVE 6412 S CICERO AVE 6432 S CICERO AVE 6433 S CICERO AVE 6433 S CICERO AVE 6433 S CICERO AVE 6501 W 63RD PL 6427 S CICERO AVE 5601 S CICERO AVE 5602 W 63RD PL 6122 W 60TH ST 4259 W 55TH ST 3717 W 49TH ST 3953 S PULASKI RD 4712 S KEDZIE AVE 4910 S WESTERN AVE 4910 S WESTERN AVE 4912 S WESTERN AVE 4915 S CAMPBELL AVE 4918 S CAMPBELL AVE 4925 ARTESIAN AVE 4919 S CAMPBELL AVE 4961 S CAMPBELL AVE 4961 S WESTERN AVE 4918 S WESTERN AVE 4918 S WESTERN AVE 4918 S WESTERN AVE 4918 S WESTERN AVE | Owned by City | RS-3 POS-2 RS-3 B3-2 B1-1 B1-1 B1-1 B1-1 B1-1 B1-1 B1-1 B1 | 12 MCKINLEY PARK 12 MCKINLEY PARK 12 MCKINLEY PARK 12 SOUTH LAWNDALE 13 CLEARING 14 CLEARING 15 CLEARING 16 CLEARING 17 CLEARING 18 CLEARING 19 CLEARING 19 CLEARING 19 CLEARING 10 CLEARING 10 CLEARING 10 CLEARING 11 CLEARING 12 CLEARING 13 CLEARING 14 GAGEP LEDON 14 ARCHER HEIGHTS 16 ARCHER HEIGHTS 16 ARCHER HEIGHTS 17 BRIGHTON PARK 18 GAGE PARK 19 GAGE PARK 19 GAGE PARK 10 GAGE PARK 11 GAGE PARK 11 GAGE PARK 12 GAGE PARK 13 GAGE PARK 14 GAGE PARK 14 GAGE PARK 15 GAGE PARK 16 GAGE PARK 17 GAGE PARK 18 GAGE PARK | Verified Unverified Verified Unverified | 3/2/1995 |
| 17-31-229-041-0000 17-31-213-014-0000 16-36-203-017-0000 16-24-315-014-0000 19-22-108-042-0000 19-22-108-043-0000 19-22-108-043-0000 19-22-108-043-0000 19-22-108-043-0000 19-22-108-013-0000 19-22-108-013-0000 19-22-108-013-0000 19-22-108-013-0000 19-22-108-013-0000 19-22-108-013-0000 19-13-109-044-0000 19-13-109-044-0000 19-17-308-041-0000 19-17-308-041-0000 19-11-117-047-0000 19-11-117-047-0000 19-11-117-047-0000 19-11-215-001-0000 19-11-215-001-0000 19-11-215-001-0000 19-11-215-001-0000 19-11-215-001-0000 19-11-215-001-0000 19-11-215-001-0000 19-11-215-001-0000 19-11-215-001-0000 19-11-215-001-0000 19-11-215-001-0000 19-11-215-001-0000 19-11-215-001-0000 19-11-215-001-0000 19-11-215-001-0000 19-11-215-001-0000 19-11-215-001-0000 19-11-215-001-0000 19-11-215-001-0000 19-11-215-001-0000 19-11-216-001-0000 19-11-216-001-0000 19-11-216-001-0000 19-11-216-001-0000 19-11-216-001-0000 19-11-216-001-0000 | 1644 W 35TH ST 1154 S ROBINSON ST 2438 W 34TH PL 2860 W CERMAK RD 6429 S CICERO AVE 6411 S CICERO AVE 6411 S CICERO AVE 6411 S CICERO AVE 6411 S CICERO AVE 6413 S CICERO AVE 6413 S CICERO AVE 6413 S CICERO AVE 6435 S CICERO AVE 6435 S CICERO AVE 6436 S CICERO AVE 6436 S CICERO AVE 5616 W 63RD PL 6427 S CICERO AVE 5624 W 63RD PL 6427 S CICERO AVE 5601 S CICERO AVE 5602 W 63RD PL 6122 W 60TH ST 4259 W 55TH ST 3717 W 49TH ST 3953 S PULASKI RD 4712 S KEDZIE AVE 4910 S WESTERN AVE 4910 S WESTERN AVE 4912 S WESTERN AVE 4912 S WESTERN AVE 4912 S CICERO AVE 4844 S KEDZIE AVE 4922 S ARTESIAN AVE 49916 S WESTERN AVE 4918 S WESTERN AVE 4918 S WESTERN AVE 4918 S WESTERN AVE 4918 S WESTERN AVE 4923 S ARTESIAN AVE 4923 S ARTESIAN AVE 5227 S CICERO AVE | Owned by City | RS-3 POS-2 RS-3 B3-2 B1-1 B1-1 B1-1 B1-1 B1-1 B1-1 B1-1 B1 | 12 MCKINLEY PARK 12 MCKINLEY PARK 12 MCKINLEY PARK 12 SOUTH LAWNDALE 13 CLEARING 14 CLEARING 15 CLEARING 16 CLEARING 17 CLEARING 18 CLEARING 19 CLEARING 19 CLEARING 19 CLEARING 10 CLEARING 10 CLEARING 10 CLEARING 11 CLEARING 11 CLEARING 12 CLEARING 13 CLEARING 14 ARCHER HEIGHTS 15 CLEARING 16 CLEARING 17 CLEARING 18 CLEARING 19 CLEARING 19 CLEARING 10 CLEARING 10 CLEARING 11 CLEARING 11 CLEARING 12 CLEARING 13 CLEARING 14 ARCHER HEIGHTS 15 CREARING 16 AGGE PARK 16 GAGE PARK 17 CAGE PARK 18 GAGE PARK 19 CAGE PAR | Verified Unverified Verified Unverified Verified Unverified | 3/2/1995 |
| 17-31-229-041-0000 17-31-213-014-0000 18-34-315-014-0000 18-24-315-014-0000 19-22-108-012-0000 19-22-108-03-0000 19-22-108-03-0000 19-22-108-007-0000 19-22-108-007-0000 19-22-108-013-0000 19-22-108-013-0000 19-22-108-013-0000 19-22-108-013-0000 19-22-108-013-0000 19-22-108-013-0000 19-22-108-013-0000 19-13-109-044-0000 19-13-109-044-0000 19-17-100-026-0000 19-17-100-026-0000 19-11-117-047-0000 16-14-106-001-0000 19-11-216-018-000 19-12-215-002-0000 19-12-215-002-0000 19-12-215-003-0000 19-12-215-003-0000 19-12-215-003-0000 19-12-215-003-0000 19-12-215-030-0000 19-12-215-030-0000 19-12-215-030-0000 19-12-215-030-0000 19-12-215-030-0000 19-12-215-030-0000 19-12-215-030-0000 19-12-215-030-0000 19-12-215-030-0000 19-12-216-031-0000 19-12-216-031-0000 19-12-216-031-0000 19-12-216-031-0000 19-12-216-031-0000 19-12-216-031-0000 19-11-204-0240-0000 19-11-204-028-0000 19-11-204-028-0000 | 1644 W 35TH ST 3154 S ROBINSON ST 2438 W 34TH PL 2860 W CERMAK RD 6429 S CICERO AVE 6411 S CICERO AVE 6411 S CICERO AVE 6411 S CICERO AVE 6415 S CICERO AVE 6417 S CICERO AVE 6417 S CICERO AVE 6418 S CICERO AVE 6425 S CICERO AVE 6425 S CICERO AVE 6433 S CICERO AVE 6433 S CICERO AVE 65616 W 63RD PL 6427 S CICERO AVE 5601 S CICERO AVE 5602 W 63RD PL 6122 W 60TH ST 3717 W 49TH ST 3973 S PULASKI RD 4712 S KEDZIE AVE 4917 S CAMPBELL AVE 4917 S CAMPBELL AVE 4918 S CAMPBELL AVE 4918 S CAMPBELL AVE 4919 S CAMPBELL AVE 4919 S CAMPBELL AVE 4922 S ARTESIAN AVE 4919 S CAMPBELL AVE 4919 S CAMPBELL AVE 4922 S ARTESIAN AVE 4918 S W SSTERN AVE 4918 S S REDEILE AVE 4923 S ARTESIAN AVE 4923 S ARTESIAN AVE 4923 S CICERO AVE 5016 S CHRISTIANA AVE 5016 S CHRISTIANA AVE 5036 S CHRISTIANA AVE | Owned by City | RS-3 POS-2 RS-3 B3-2 B1-1 B1-1 B1-1 B1-1 B1-1 B1-1 B1-1 B1 | 12 MCKINLEY PARK 12 MCKINLEY PARK 12 MCKINLEY PARK 12 SOUTH LAWNDALE 13 CLEARING 14 CLEARING 15 CLEARING 16 CLEARING 17 CLEARING 18 CLEARING 19 CLEARING 19 CLEARING 19 CLEARING 10 CLEARING 10 CLEARING 10 CLEARING 11 CLEARING 11 CLEARING 12 CLEARING 13 CLEARING 14 ARCHER HEIGHTS 14 ARCHER HEIGHTS 14 ARCHER HEIGHTS 14 GAGE PARK 14 GAGE P | Verified Unverified Verified Unverified | 3/2/1995 |
| 17-31-229-041-0000 17-31-213-014-0000 16-36-203-017-0000 16-24-315-014-0000 19-22-108-012-0000 19-22-108-012-0000 19-22-108-012-0000 19-22-108-0000 19-22-108-0000 19-22-108-0000 19-22-108-013-0000 19-22-108-013-0000 19-22-108-013-0000 19-22-108-013-0000 19-22-108-013-0000 19-22-108-013-0000 19-22-108-013-0000 19-13-109-044-0000 19-13-109-044-0000 19-17-100-026-0000 19-17-100-026-0000 19-11-17-000-0000 19-11-17-0000 16-14-106-001-0000 19-11-215-001-0000 19-12-215-001-0000 19-12-215-001-0000 19-12-215-001-0000 19-12-215-001-0000 19-12-215-001-0000 19-12-215-001-0000 19-12-215-001-0000 19-12-215-001-0000 19-12-215-001-0000 19-12-215-001-0000 19-12-215-001-0000 19-12-215-001-0000 19-12-215-001-0000 19-12-215-001-0000 19-12-216-021-0000 19-12-216-021-0000 19-12-216-021-0000 19-11-201-042-0000 19-11-201-0402-0000 19-11-204-028-0000 19-11-204-028-0000 19-12-205-004-0000 | 1644 W 35TH ST 1154 S ROBINSON ST 2438 W 34TH PL 2860 W CERMAK RD 6429 S CICERO AVE 6411 S CICERO AVE 6411 S CICERO AVE 6411 S CICERO AVE 6411 S CICERO AVE 6415 S CICERO AVE 6415 S CICERO AVE 6415 S CICERO AVE 6425 S CICERO AVE 6433 S CICERO AVE 6433 S CICERO AVE 6433 S CICERO AVE 6433 S CICERO AVE 5616 W 63RD PL 6427 S CICERO AVE 5624 W 63RD PL 6427 S CICERO AVE 5612 S CICERO AVE 5612 W 63RD PL 6423 S CICERO AVE 5614 W 63RD PL 6428 S CICERO AVE 5615 S S NARRAGANSETT AVE 5620 W 63RD PL 6122 W 60TH ST 4259 W 55TH ST 3717 W 49TH ST 3953 S PULASKI RD 4712 S KEDZIE AVE 4910 S WESTERN AVE 4910 S WESTERN AVE 4915 S CAMPBELL AVE 4915 S CAMPBELL AVE 4915 S CAMPBELL AVE 4916 S CAMPBELL AVE 4921 S WESTERN AVE 4941 S WESTERN AVE 4942 S ARTESIAN AVE 4943 S WESTERN AVE 4945 S CICERO AVE 5016 S CHRISTIANA AVE 5016 S CHRISTIANA AVE 5016 S CHRISTIANA AVE 5016 S CHRISTIANA AVE | Owned by City | RS-3 POS-2 RS-3 B3-2 B1-1 B1-1 B1-1 B1-1 B1-1 B1-1 B1-1 B1 | 12 MCKINLEY PARK 12 MCKINLEY PARK 12 MCKINLEY PARK 12 SOUTH LAWNDALE 13 CLEARING 14 CLEARING 15 CLEARING 16 CLEARING 17 CLEARING 18 CLEARING 19 CLEARING 19 CLEARING 19 CLEARING 10 CLEARING 10 CLEARING 10 CLEARING 11 CLEARING 11 CLEARING 12 CLEARING 13 CLEARING 14 ARCHER HEIGHTS 14 ARCHER HEIGHTS 15 RIGHTON PARK 16 GAGE PARK 16 GAGE PARK 17 GAGE PARK 18 GAGE PARK 19 GAGE PARK 19 GAGE PARK 10 GAGE PARK 10 GAGE PARK 11 GAGE PARK 12 GAGE PARK 13 GAGE PARK 14 GAGE PARK 14 GAGE PARK 15 GAGE PARK 16 GAGE PARK 17 GAGE PARK 18 GAGE PARK 18 GAGE PARK 19 GAGE PARK 19 GAGE PARK 10 GAGE PARK 10 GAGE PARK 11 GAGE PARK 12 GAGE PARK 13 GAGE PARK 14 GAGE PARK 14 GAGE PARK 14 GAGE PARK 15 GAGE PARK 16 GAGE PARK 17 GAGE PARK 18 GAGE PARK 18 GAGE PARK 19 GAGE PARK 19 GAGE PARK 10 GAGE PARK 10 GAGE PARK 11 GAGE PARK 11 GAGE PARK 12 GAGE PARK 14 GAGE PARK 14 GAGE PARK 14 GAGE PARK 15 GAGE PARK 16 GAGE PARK 17 GAGE PARK 18 BRIGHTON | Verified Unverified Verified Unverified Verified Unverified | 3/2/1995 |
| 17-31-229-041-0000 17-31-213-014-0000 16-36-203-017-0000 16-24-315-014-0000 19-22-108-042-0000 19-22-108-043-0000 19-22-108-043-0000 19-22-108-043-0000 19-22-108-043-0000 19-22-108-013-0000 19-22-108-013-0000 19-22-108-013-0000 19-22-108-013-0000 19-22-108-013-0000 19-22-108-013-0000 19-13-109-044-0000 19-13-109-044-0000 19-17-100-026-0000 19-17-308-041-0000 19-17-308-041-0000 19-11-117-047-0000 19-11-215-002-0000 19-11-215-002-0000 19-11-215-002-0000 19-11-215-003-0000 19-11-215-003-0000 19-11-215-003-0000 19-11-215-003-0000 19-11-215-003-0000 19-11-215-003-0000 19-11-215-003-0000 19-11-215-003-0000 19-11-215-003-0000 19-11-215-003-0000 19-11-215-003-0000 19-11-215-003-0000 19-11-216-037-0000 19-11-216-037-0000 19-11-216-037-0000 19-11-216-037-0000 19-11-216-037-0000 19-11-216-037-0000 19-11-216-037-0000 19-11-216-037-0000 19-11-216-037-0000 19-11-208-038-0000 19-11-208-038-0000 19-11-208-038-0000 19-11-208-038-0000 19-11-208-038-0000 19-12-208-038-0000 19-12-208-038-0000 19-12-208-038-0000 19-12-208-038-0000 19-12-208-038-0000 19-12-208-038-0000 19-12-208-038-0000 19-12-208-038-0000 19-12-208-038-0000 19-12-208-038-0000 19-12-208-038-0000 | 1644 W 35TH ST 1154 S ROBINSON ST 2438 W 34TH PL 2860 W CERMAK RD 6429 S CICERO AVE 6411 S CICERO AVE 6411 S CICERO AVE 6411 S CICERO AVE 6411 S CICERO AVE 6413 S CICERO AVE 6413 S CICERO AVE 6413 S CICERO AVE 6433 S CICERO AVE 6433 S CICERO AVE 6433 S CICERO AVE 5634 W 63RD PL 6427 S CICERO AVE 5601 S CICERO AVE 5612 W 63RD PL 6423 S CICERO AVE 5601 S CICERO AVE 5602 W 63RD PL 6122 W 60TH ST 4259 W 55TH ST 3717 W 49TH ST 3953 S PULASKI RD 4712 S KEDZIE AVE 4910 S WESTERN AVE 4910 S WESTERN AVE 4912 S WESTERN AVE 4912 S WESTERN AVE 4912 S CAMPBELL AVE 4925 S CICERO AVE 4844 S KEDZIE AVE 4922 S ARTESIAN AVE 4922 S ARTESIAN AVE 4918 S WESTERN AVE 4918 S WESTERN AVE 4918 S WESTERN AVE 4918 S WESTERN AVE 4923 S ARTESIAN AVE 5275 S CICERO AVE 5287 S CICERO AVE 5298 S ARTESIAN AVE 5297 S CICERO AVE 5298 S ARTESIAN AVE 5298 S ARTESIAN AVE 5298 S ARTESIAN AVE 5298 S PRINGFIELD AVE 6330 S WOOD ST | Owned by City | RS-3 POS-2 RS-3 B3-2 B1-1 B1-1 B1-1 B1-1 B1-1 B1-1 B1-1 B1 | 12 MCKINLEY PARK 12 MCKINLEY PARK 12 MCKINLEY PARK 12 SOUTH LAWNDALE 13 CLEARING 14 CLEARING 15 CLEARING 16 CLEARING 17 CLEARING 18 CLEARING 19 CLEARING 19 CLEARING 19 CLEARING 10 CLEARING 10 CLEARING 10 CLEARING 11 CLEARING 11 CLEARING 12 CLEARING 13 CLEARING 14 ARCHER HEIGHTS 15 ARCHER HEIGHTS 16 ARCHER HEIGHTS 17 BRIGHTON PARK 18 GAGE PARK 19 GAGE PARK 19 GAGE PARK 19 GAGE PARK 10 GAGE PARK 10 GAGE PARK 11 GAGE PARK 11 GAGE PARK 12 GAGE PARK 13 GAGE PARK 14 GAGE PARK 15 GAGE PARK 16 GAGE PARK 17 GAGE PARK 18 GAGE PARK 19 GAGE PARK 19 GAGE PARK 19 GAGE PARK 10 GAGE PARK 10 GAGE PARK 11 GAGE PARK 12 GAGE PARK 13 GAGE PARK 14 GAGE PARK 14 GAGE PARK 15 GAGE PARK 16 GAGE PARK 17 GAGE PARK 18 GAGE PARK 19 GAGE PARK 19 GAGE PARK 19 GAGE PARK 10 GAGE PARK 10 GAGE PARK 11 GAGE PARK 12 GAGE PARK 13 GAGE PARK 14 GAGE PARK 14 GAGE PARK 15 GAGE PARK 16 GAGE PARK 17 GAGE PARK 18 GAGE PARK 19 GAGE PARK 19 GAGE PARK 19 GAGE PARK 10 GAGE PARK 10 GAGE PARK 10 GAGE PARK 11 GAGE PARK 11 GAGE PARK 12 GAGE PARK 13 GAGE PARK 14 GAGE PARK 15 GAGE PARK 16 GAGE PARK 17 GAGE PARK 18 GAGE PARK 19 GAGE PARK 19 GAGE PARK 19 GAGE PARK 10 GAGE PARK 10 GAGE PARK 10 GAGE PARK 11 GAGE PARK 12 GAGE PARK 14 GAGE PARK 15 GAGE PARK 16 GAGE PARK 17 GAGE PARK 18 GAGE PARK 18 GAGE PARK 19 GAGE PARK 19 GAGE PARK 19 GAGE PARK 10 GAGE PARK 11 G | Verified Unverified Verified Unverified | 3/2/1995 |
| 17-31-229-041-0000 17-31-213-014-0000 17-31-213-014-0000 18-34-315-014-0000 19-22-108-012-0000 19-22-108-013-0000 19-22-108-0000 19-22-108-0000 19-22-108-0000 19-22-108-013-0000 19-22-108-013-0000 19-22-108-013-0000 19-22-108-013-0000 19-22-108-013-0000 19-22-108-013-0000 19-22-108-013-0000 19-22-108-013-0000 19-13-109-044-0000 19-13-109-044-0000 19-17-100-026-0000 19-17-100-026-0000 19-17-100-026-0000 19-11-117-047-0000 16-14-106-001-0000 19-11-216-018-0000 19-12-216-018-0000 19-12-216-019-0000 19-12-216-019-0000 19-12-216-019-0000 19-12-216-019-0000 19-12-216-019-0000 19-12-216-019-0000 19-12-216-019-0000 19-12-216-019-0000 19-12-216-019-0000 19-12-216-019-0000 19-12-216-019-0000 19-12-216-019-0000 19-12-216-020-0000 19-12-216-021-00000 19-12-216-021-00000 19-12-216-021-00000 19-12-216-021-00000 19-11-204-028-00000 19-11-204-028-00000 19-11-204-028-00000 19-11-204-028-00000 19-11-204-028-00000 19-11-204-028-00000 19-12-2108-028-00000 19-12-2108-028-00000 19-12-2108-028-00000 19-12-2108-028-00000 19-12-2108-028-00000 19-12-2108-028-00000 19-12-2108-028-00000 19-12-2108-028-00000 19-12-2108-028-00000 19-12-2108-028-00000 19-12-109-0308-048-00000 20-19-2211-037-00000 | 1644 W 35TH ST 1154 S ROBINSON ST 2438 W 34TH PL 2860 W CERMAK RD 6429 S CICERO AVE 6411 S CICERO AVE 6411 S CICERO AVE 6411 S CICERO AVE 6417 S CICERO AVE 6417 S CICERO AVE 6418 S CICERO AVE 6418 S CICERO AVE 6425 S CICERO AVE 6425 S CICERO AVE 6433 S CICERO AVE 6433 S CICERO AVE 5616 W 63RD PL 6427 S CICERO AVE 5601 S CICERO AVE 5618 S PLASSA PL 6122 W 60TH ST 4259 W 55TH ST 3717 W 49TH ST 3953 S PULASKI RD 4712 S KEDZIE AVE 4917 S CAMPBELL AVE 4915 S CAMPBELL AVE 4915 S CAMPBELL AVE 4915 S CAMPBELL AVE 4918 S CAMPBELL AVE 4919 S CAMPBELL AVE 4922 S ARTESIAN AVE 4918 S WESTERN AVE 4918 S WESTERN AVE 4918 S WESTERN AVE 4923 S ARTESIAN AVE 5016 S CHRISTIANA AVE 5016 S CHRISTIANA AVE 5034 S WOOD ST 6436 S WOOD ST | Owned by City | RS-3 POS-2 RS-3 RS-3 RS-2 RS-1 RS-1 RS-1 RS-1 RS-1 RS-1 RS-1 RS-1 | 12 MCKINLEY PARK 12 MCKINLEY PARK 12 MCKINLEY PARK 12 MCKINLEY PARK 12 SOUTH LAWNDALE 13 CLEARING 14 CLEARING 15 CLEARING 16 CLEARING 17 CLEARING 18 CLEARING 19 CLEARING 19 CLEARING 19 CLEARING 10 CLEARING 10 CLEARING 10 CLEARING 11 CLEARING 11 CLEARING 12 CLEARING 13 CLEARING 14 ARCHER HEIGHTS 14 ARCHER HEIGHTS 14 ARCHER HEIGHTS 14 GAGE PARK 15 GAGE PARK 16 GAGE PARK 17 GAGE PARK 18 GRAFIELD RIDGE 18 GAGE PARK 19 GAGE PARK | Verified Unverified Verified Unverified | 3/2/1995 |
| 17-31-229-041-0000 17-31-213-014-0000 18-36-203-017-0000 16-34-315-014-0000 19-22-108-012-0000 19-22-108-012-0000 19-22-108-012-0000 19-22-108-0000 19-22-108-0000 19-22-108-010-0000 19-22-108-013-0000 19-22-108-013-0000 19-22-108-013-0000 19-22-108-013-0000 19-22-108-013-0000 19-22-108-013-0000 19-13-109-044-0000 19-13-109-040-0000 19-17-100-026-0000 19-17-100-070-0000 19-11-17-07-0000 19-11-17-07-0000 19-11-17-08-0000 19-11-215-001-0000 19-11-215-001-0000 19-12-215-001-0000 19-12-215-001-0000 19-12-215-001-0000 19-12-215-001-0000 19-12-215-001-0000 19-12-215-001-0000 19-12-215-001-0000 19-12-215-001-0000 19-12-215-001-0000 19-12-215-001-0000 19-12-215-001-0000 19-12-215-001-0000 19-12-215-001-0000 19-12-215-001-0000 19-12-215-001-0000 19-12-216-001-0000 19-12-216-001-0000 19-12-216-001-0000 19-12-208-028-0000 19-12-208-028-0000 19-12-208-028-0000 20-19-203-034-0000 20-19-203-034-0000 20-19-211-041-0000 | 1644 W 35TH ST 1154 S ROBINSON ST 2438 W 34TH PL 2860 W CERMAK RD 6429 S CICERO AVE 6411 S CICERO AVE 6412 S CICERO AVE 6432 S CICERO AVE 6433 S CICERO AVE 6433 S CICERO AVE 6433 S CICERO AVE 6434 S CICERO AVE 65616 W 63RD PL 6427 S CICERO AVE 5601 S CICERO AVE 5602 W 63RD PL 6122 W 60TH ST 4259 W 55TH ST 3717 W 49TH ST 3953 S PULASKI RD 4712 S KEDZIE AVE 4910 S WESTERN AVE 4915 S CAMPBELL AVE 4915 S CAMPBELL AVE 4915 S CAMPBELL AVE 4915 S CAMPBELL AVE 4921 S WESTERN AVE 4963 W 45TH ST 4919 S CAMPBELL AVE 4921 S ARTESIAN AVE 4918 S WESTERN AVE 4918 S WESTERN AVE 4938 S WESTERN AVE | Owned by City | RS-3 POS-2 RS-3 B3-2 B1-1 B1-1 B1-1 B1-1 B1-1 B1-1 B1-1 B1 | 12 MCKINLEY PARK 12 MCKINLEY PARK 12 MCKINLEY PARK 12 SOUTH LAWNDALE 13 CLEARING 14 CLEARING 15 CLEARING 16 CLEARING 17 CLEARING 18 CLEARING 19 CLEARING 19 CLEARING 19 CLEARING 10 CLEARING 10 CLEARING 10 CLEARING 10 CLEARING 11 CLEARING 11 CLEARING 12 CLEARING 13 CLEARING 14 ARCHER HEIGHTS 14 ARCHER HEIGHTS 14 BRIGHTON PARK 14 GAGE PARK 15 GAGE PARK 16 GAGE PARK 16 GAGE PARK 17 GAGE PARK 18 GAGE PARK 19 GAGE PA | Verified Unverified Verified Unverified Verified Verified Verified | 3/2/1995 |
| 17-31-229-041-0000 17-31-213-014-0000 16-36-203-017-0000 16-24-315-014-0000 19-22-108-012-0000 19-22-108-012-0000 19-22-108-007-0000 19-22-108-007-0000 19-22-108-007-0000 19-22-108-007-0000 19-22-108-013-0000 19-22-108-013-0000 19-22-108-013-0000 19-22-108-013-0000 19-22-108-013-0000 19-13-109-044-0000 19-17-100-026-0000 19-17-100-026-0000 19-17-308-041-0000 19-17-308-041-0000 19-11-101-001-0000 19-11-117-047-0000 19-11-216-019-0000 19-11-215-002-0000 19-11-215-002-0000 19-11-215-003-0000 19-11-215-003-0000 19-11-215-003-0000 19-11-215-003-0000 19-11-215-003-0000 19-11-215-003-0000 19-11-215-003-0000 19-11-215-003-0000 19-11-215-003-0000 19-11-215-003-0000 19-11-215-003-0000 19-11-215-003-0000 19-11-216-037-0000 19-11-216-037-0000 19-11-204-028-0000 19-11-204-028-0000 19-11-204-028-0000 19-11-204-028-0000 19-11-204-028-0000 19-11-204-028-0000 19-11-204-028-0000 19-11-203-03-04000 20-19-211-037-0000 20-19-211-037-0000 | 1644 W 35TH ST 1154 S ROBINSON ST 2438 W 34TH PL 2860 W CERMAK RD 6429 S CICERO AVE 6411 S CICERO AVE 6413 S CICERO AVE 6413 S CICERO AVE 6435 S CICERO AVE 6435 S CICERO AVE 6436 S CICERO AVE 6436 S CICERO AVE 6436 S CICERO AVE 5616 W 63RD PL 6427 S CICERO AVE 5624 W 63RD PL 6427 S CICERO AVE 5635 S NARRAGANSETT AVE 5601 S CICERO AVE 5633 S NARRAGANSETT AVE 5601 W 65TH ST 3717 W 49TH ST 3953 S PULASKI RD 4712 S KEDZIE AVE 4910 S WESTERN AVE 4910 S WESTERN AVE 4912 S WESTERN AVE 4912 S WESTERN AVE 4912 S WESTERN AVE 4912 S CICERO AVE 4844 S KEDZIE AVE 4925 ARTESIAN AVE 4922 S ARTESIAN AVE 4922 S ARTESIAN AVE 4918 S WESTERN AVE 4928 S ARTESIAN AVE 5016 S CHRISTIANA AVE 5036 S WOOD ST 6436 S WOOD ST 6436 S WOOD ST 6438 S WOOD ST 6438 S WOOD ST 6648 S WOOD ST 6640 S HERMITAGE AVE | Owned by City | RS-3 POS-2 RS-3 RS-3 RS-2 RS-1 RS-1 RS-1 RS-1 RS-1 RS-1 RS-1 RS-1 | 12 MCKINLEY PARK 12 MCKINLEY PARK 12 MCKINLEY PARK 12 SOUTH LAWNDALE 13 CLEARING 14 CLEARING 15 CLEARING 16 CLEARING 17 CLEARING 18 CLEARING 19 CLEARING 19 CLEARING 19 CLEARING 10 CLEARING 10 CLEARING 10 CLEARING 11 CLEARING 11 CLEARING 12 CLEARING 13 CLEARING 14 ARCHER HEIGHTS 15 ARCHER HEIGHTS 16 ARCHER HEIGHTS 16 ARCHER HEIGHTS 17 BRIGHTON PARK 18 GAGE PARK 19 GAGE PARK 19 GAGE PARK 19 GAGE PARK 10 GAGE PARK 10 GAGE PARK 11 GAGE PARK 11 GAGE PARK 12 GAGE PARK 13 GAGE PARK 14 GAGE PARK 15 GAGE PARK 16 GAGE PARK 17 GAGE PARK 18 GAGE PARK 19 GAGE PARK 19 GAGE PARK 19 GAGE PARK 10 GAGE PARK 10 GAGE PARK 11 GAGE PARK 12 GAGE PARK 13 GAGE PARK 14 GAGE PARK 14 GAGE PARK 15 GAGE PARK 16 GAGE PARK 17 GAGE PARK 18 GAGE PARK 19 GAGE PARK 19 GAGE PARK 19 GAGE PARK 19 GAGE PARK 10 GAGE PARK 10 GAGE PARK 11 GAGE PARK 11 GAGE PARK 12 GAGE PARK 13 GAGE PARK 14 GAGE PARK 14 GAGE PARK 15 GAGE PARK 16 GAGE PARK 17 GAGE PARK 18 GAGE PARK 19 GAGE PARK 19 GAGE PARK 19 GAGE PARK 19 GAGE PARK 10 GAGE PARK 10 GAGE PARK 10 GAGE PARK 10 GAGE PARK 11 GAGE PARK 12 GAGE PARK 13 GAGE PARK 14 GAGE PARK 15 GAGE PARK 16 GAGE PARK 17 GAGE PARK 18 GAGE PARK 19 GAGE PARK 19 GAGE PARK 19 GAGE PARK 10 GAGE PARK 11 GAGE PARK 11 GAGE PARK 12 GAGE PARK 13 GAGE PARK 14 GAGE PARK 15 GAGE PARK 16 GAGE PARK 17 GAGE PARK 18 GAGE PARK 19 GAGE PARK 19 GAGE PARK 19 GAGE PARK 10 GAGE PARK 11 GAGE PARK 11 GAGE PARK 11 GAGE PARK 12 GAGE PARK 14 GAGE PARK 15 GAGE PARK 16 GAGE PARK 17 GAGE PARK 18 GAGE PARK 19 GAGE PARK 19 GAGE PARK 10 GAGE PAR | Verified Unverified Verified Unverified Verified Verified Verified Verified Verified Verified Verified Verified | 3/2/1995 |
| 17-31-229-041-0000 17-31-213-014-0000 18-34-315-014-0000 18-24-315-014-0000 19-22-108-012-0000 19-22-108-012-0000 19-22-108-0000 19-22-108-0000 19-22-108-0000 19-22-108-013-0000 19-22-108-013-0000 19-22-108-013-0000 19-22-108-013-0000 19-22-108-013-0000 19-22-108-013-0000 19-22-108-013-0000 19-12-108-013-0000 19-13-109-044-0000 19-13-109-044-0000 19-17-100-026-0000 19-17-100-026-0000 19-11-17-00-0000 19-11-17-00-0000 19-11-21-0000 19-11-21-0000 19-11-21-00000 19-11-21-10-033-0000 19-12-215-001-0000 19-12-215-001-0000 19-12-215-001-0000 19-12-215-001-0000 19-12-215-001-0000 19-12-215-003-0000 19-12-215-003-0000 19-12-215-003-0000 19-12-215-003-0000 19-12-215-003-0000 19-12-215-003-0000 19-12-216-019-0000 19-12-216-019-0000 19-12-216-019-0000 19-12-216-019-0000 19-12-216-019-0000 19-12-216-020-0000 19-12-216-020-0000 19-11-204-020-0000 19-11-204-028-0000 19-12-216-03-0000 19-12-10-03-0000 19-12-10-03-0000 19-12-10-03-0000 19-12-10-03-0000 19-12-10-03-0000 19-12-10-03-0000 19-12-10-03-0000 19-12-10-03-0000 19-12-10-03-03-0000 20-19-211-037-0000 20-19-211-037-0000 20-19-218-034-0000 20-19-218-034-0000 20-19-218-034-0000 20-19-218-034-0000 20-19-218-034-0000 | 1644 W 35TH ST 1154 S ROBINSON ST 2438 W 34TH PL 2860 W CERMAK RD 6429 S CICERO AVE 6411 S CICERO AVE 6411 S CICERO AVE 6411 S CICERO AVE 6417 S CICERO AVE 6417 S CICERO AVE 6418 S CICERO AVE 6418 S CICERO AVE 6425 S CICERO AVE 6425 S CICERO AVE 6433 S CICERO AVE 5616 W 63RD PL 6427 S CICERO AVE 5601 S CICERO AVE 5602 W 63RD PL 6122 W 60TH ST 4259 W 55TH ST 3717 W 49TH ST 3953 S PULASKI RD 4712 S KEDZIE AVE 4911 S CAMPBELL AVE 4910 S WESTERN AVE 4915 S CAMPBELL AVE 4921 S VESTERN AVE 4918 S CAMPBELL AVE 4922 S ARTESIAN AVE 4919 S CAMPBELL AVE 4923 S ARTESIAN AVE 4919 S CAMPBELL AVE 4923 S ARTESIAN AVE 4918 S WESTERN AVE 4918 S WESTERN AVE 4918 S WESTERN AVE 4921 S VESTERN AVE 4918 S CANCELIE AVE 4922 S ARTESIAN AVE 4918 S CANCELIE AVE 4923 S ARTESIAN AVE 4923 S ARTESIAN AVE 4923 S ARTESIAN AVE 4923 S ARTESIAN AVE 5016 S CHRISTIANA AVE 5016 S CHRI | Owned by City | RS-3 POS-2 RS-3 RS-3 RS-2 B1-1 B1-1 B1-1 B1-1 B1-1 B1-1 B1-1 B1 | 12 MCKINLEY PARK 12 MCKINLEY PARK 12 MCKINLEY PARK 12 MCKINLEY PARK 13 CLEARING 14 CLEARING 15 CLEARING 16 CLEARING 17 CLEARING 18 CLEARING 19 CLEARING 19 CLEARING 19 CLEARING 19 CLEARING 10 CLEARING 10 CLEARING 10 CLEARING 10 CLEARING 10 CLEARING 11 CLEARING 11 CLEARING 12 CLEARING 13 CLEARING 14 GACHER HEIGHTS 14 ARCHER HEIGHTS 14 RACHER HEIGHTS 14 GAGE PARK 15 GAGE PARK 16 GAGE PARK 17 GAGE PARK 18 GAGE PARK 18 GAGE PARK 19 GAGE PARK | Verified Unverified Verified Unverified Verified Verified Verified Verified Verified Verified Verified Verified | 3/2/1995 |
| 17-31-229-041-0000 17-31-213-014-0000 18-36-203-017-0000 16-34-315-014-0000 19-22-108-012-0000 19-22-108-013-0000 19-22-108-013-0000 19-22-108-007-0000 19-22-108-007-0000 19-22-108-013-0000 19-22-108-013-0000 19-22-108-013-0000 19-22-108-013-0000 19-22-108-013-0000 19-22-108-013-0000 19-13-109-044-0000 19-13-109-049-0000 19-17-100-026-0000 19-17-100-026-0000 19-17-100-026-0000 19-17-100-026-0000 19-11-117-047-0000 16-14-106-001-0000 19-11-215-002-0000 19-12-215-002-0000 19-12-215-002-0000 19-12-215-003-0000 19-12-215-003-0000 19-12-215-003-0000 19-12-215-003-0000 19-12-215-003-0000 19-12-215-003-0000 19-12-215-003-0000 19-12-215-003-0000 19-12-215-003-0000 19-12-215-003-0000 19-12-215-003-0000 19-12-215-003-0000 19-12-216-003-0000 19-12-216-003-0000 19-12-216-003-0000 19-12-216-003-0000 19-12-216-037-0000 19-12-208-028-0000 19-12-208-028-0000 19-12-208-028-0000 19-12-208-038-0000 20-19-211-041-0000 20-19-211-041-0000 20-19-211-041-0000 20-19-218-034-00000 20-19-211-041-0000 20-19-218-034-00000 20-19-218-034-00000 20-19-218-034-00000 20-19-218-034-00000 20-19-228-032-00000 20-19-228-032-00000 20-19-228-032-00000 20-19-228-032-00000 20-19-228-032-00000 | 1644 W 35TH ST 1154 S ROBINSON ST 2438 W 34TH PL 2860 W CERMAK RD 6429 S CICERO AVE 6411 S CICERO AVE 6411 S CICERO AVE 6411 S CICERO AVE 6411 S CICERO AVE 6415 S CICERO AVE 6415 S CICERO AVE 6415 S CICERO AVE 6425 S CICERO AVE 6436 S CICERO AVE 6436 S CICERO AVE 6436 S CICERO AVE 6437 S CICERO AVE 6438 S CICERO AVE 6516 W 63RD PL 6427 S CICERO AVE 5616 W 63RD PL 6427 S CICERO AVE 5616 W 63RD PL 6428 S CICERO AVE 5612 W 63RD PL 6428 S CICERO AVE 5613 S ANARRAGANSETT AVE 5620 W 63RD PL 6122 W 60TH ST 4259 W 55TH ST 3717 W 49TH ST 3953 S PULASKI RD 4712 S KEDZIE AVE 4910 S WESTERN AVE 4910 S WESTERN AVE 4915 S CAMPBELL AVE 4915 S CAMPBELL AVE 4915 S CAMPBELL AVE 4921 S ARTESIAN AVE 4926 S WESTERN AVE 4968 S WESTERN AVE 4968 S WESTERN AVE 4918 S WESTERN AVE 49318 S WESTERN AVE 4932 S ARTESIAN AVE 49318 S WESTERN AVE 4932 S ARTESIAN AVE 49318 S WESTERN AVE 4932 S ARTESIAN AVE 4932 S ARTESIAN AVE 49318 S WESTERN AVE 4932 S ARTESIAN AVE 49318 S WESTERN AVE 4932 S ARTESIAN AVE 49318 S WESTERN AVE 4932 S ARTESIAN AVE 5043 S WOOD ST 6448 S WOOD ST 6448 S WOOD ST 6642 S HONORE ST 6636 S HERMITAGE AVE | Owned by City | RS-3 POS-2 RS-3 B3-2 B1-1 B1-1 B1-1 B1-1 B1-1 B1-1 B1-1 B1 | 12 MCKINLEY PARK 12 MCKINLEY PARK 12 MCKINLEY PARK 12 SOUTH LAWNDALE 13 CLEARING 14 CLEARING 15 CLEARING 16 CLEARING 17 CLEARING 18 CLEARING 19 CLEARING 19 CLEARING 19 CLEARING 10 CLEARING 10 CLEARING 10 CLEARING 11 CLEARING 11 CLEARING 12 CLEARING 13 CLEARING 14 ARCHER HEIGHTS 14 ARCHER HEIGHTS 14 BRIGHTON PARK 14 GAGE PARK 15 GAGE PARK 16 GAGE PARK 17 GAGE PARK 18 GAGE PARK 19 GAGE PARK 19 GAGE PARK 19 GAGE PARK 10 GAGE PARK 11 GAGE PARK 11 GAGE PARK 12 GAGE PARK 13 GAGE PARK 14 GAGE PARK 15 GAGE PARK 16 GAGE PARK 17 GAGE PARK 18 GAGE PARK 19 GAGE PARK 19 GAGE PARK 19 GAGE PARK 10 GAGE PARK 10 GAGE PARK 11 GAGE PARK 12 GAGE PARK 13 GAGE PARK 14 GAGE PARK 15 GAGE PARK 16 GAGE PARK 17 GAGE PARK 18 GAGE PARK 19 GAGE PARK 19 GAGE PARK 19 GAGE PARK 10 GAGE PARK 10 GAGE PARK 10 GAGE PARK 11 GAGE PARK 12 GAGE PARK 13 GAGE PARK 14 GAGE PARK 15 GAGE PARK 16 GAGE PARK 17 GAGE PARK 18 GAGE PARK 19 GAGE PARK 19 GAGE PARK 19 GAGE PARK 10 GAGE PARK 10 GAGE PARK 10 GAGE PARK 11 GAGE PARK 11 GAGE PARK 12 GAGE PARK 13 GAGE PARK 14 GAGE PARK 15 GAGE PARK 16 GAGE PARK 17 GAGE PARK 18 GAGE PARK 19 GAGE PARK 19 GAGE PARK 19 GAGE PARK 10 GAGE PARK 11 GAGE PARK 11 GAGE PARK 11 GAGE PARK 12 GAGE PARK 13 GAGE PARK 14 GAGE PARK 15 GAGE PARK 16 GAGE PARK 17 GAGE PARK 18 GAGE PARK 19 GAGE PARK 19 GAGE PARK 10 GAGE PARK 11 GAGE PARK 11 GAGE PA | Verified Unverified Verified Unverified Verified Verified Verified Verified Verified Verified Verified Verified Verified | 3/2/1995 |
| 17-31-229-041-0000 17-31-213-014-0000 17-31-213-014-0000 18-34-315-014-0000 19-22-108-012-0000 19-22-108-012-0000 19-22-108-007-0000 19-22-108-007-0000 19-22-108-007-0000 19-22-108-013-0000 19-22-108-013-0000 19-22-108-013-0000 19-22-108-013-0000 19-22-108-013-0000 19-22-108-013-0000 19-22-108-013-0000 19-12-108-019-0000 19-17-100-026-0000 19-17-100-026-0000 19-17-100-026-0000 19-11-117-047-0000 19-11-117-047-0000 19-11-215-002-0000 19-11-215-002-0000 19-11-215-002-0000 19-11-215-003-0000 19-12-215-003-0000 19-12-215-003-0000 19-12-215-003-0000 19-12-215-003-0000 19-12-215-003-0000 19-12-215-003-0000 19-12-215-003-0000 19-12-216-021-0000 19-12-216-021-0000 19-12-216-037-0000 19-12-216-037-0000 19-12-216-037-0000 19-12-216-037-0000 19-12-216-037-0000 19-12-216-037-0000 19-12-216-037-0000 19-12-216-037-0000 19-12-216-037-0000 19-12-216-037-0000 19-12-216-037-0000 19-12-216-037-0000 19-12-216-038-0000 19-12-208-038-0000 19-12-208-038-0000 19-12-11-037-0000 20-19-211-037-0000 20-19-211-037-0000 20-19-211-037-0000 20-19-211-037-0000 20-19-211-037-0000 20-19-211-037-0000 20-19-211-037-0000 20-19-211-037-0000 20-19-211-037-0000 20-19-211-037-0000 20-19-211-037-0000 20-19-211-037-0000 20-19-211-037-0000 | 1644 W 35TH ST 3154 S ROBINSON ST 2438 W 34TH PL 2860 W CERMAK RD 6429 S CICERO AVE 6411 S CICERO AVE 6412 S CICERO AVE 6413 S CICERO AVE 6415 S CICERO AVE 6425 S CICERO AVE 6426 S CICERO AVE 6426 S CICERO AVE 6427 S CICERO AVE 5616 W 63RD PL 6427 S CICERO AVE 5624 W 63RD PL 6423 S CICERO AVE 5620 W 63RD PL 6423 S CICERO AVE 5620 W 63RD PL 6122 W 60TH ST 4259 W 55TH ST 3717 W 49TH ST 3953 S PULASKI RD 4712 S KEDZIE AVE 4917 S CAMPBELL AVE 4915 S CAMPBELL AVE 4915 S WESTERN AVE 4915 S CAMPBELL AVE 4922 S ARTESIAN AVE 4922 S ARTESIAN AVE 4925 A STESIAN AVE 4916 S WESTERN AVE 4916 S WESTERN AVE 4916 S WESTERN AVE 4917 S CELERO AVE 4918 S WESTERN AVE 4918 S WESTERN AVE 4919 S CAMPBELL AVE 4922 S ARTESIAN AVE 4916 S WESTERN AVE 4918 S WESTERN AVE 4923 S ARTESIAN AVE 5227 S CICERO AVE 5016 S CHRISTIANA AVE 5232 W 48TH ST 4516 S SPRINGFIELD AVE 6340 S WOOD ST 6448 S WOOD ST 6448 S WOOD ST 6436 S HERMITAGE AVE 6560 S HERMITAGE AVE | Owned by City | RS-3 POS-2 RS-3 RS-3 RS-2 B1-1 B1-1 B1-1 B1-1 B1-1 B1-1 B1-1 B1 | 12 MCKINLEY PARK 12 MCKINLEY PARK 12 MCKINLEY PARK 12 SOUTH LAWNDALE 13 CLEARING 14 CLEARING 15 CLEARING 16 CLEARING 17 CLEARING 18 CLEARING 19 CLEARING 19 CLEARING 19 CLEARING 10 CLEARING 10 CLEARING 10 CLEARING 11 CLEARING 11 CLEARING 11 CLEARING 12 CLEARING 13 WEST ELSDON 14 ARCHER HEIGHTS 14 ARCHER HEIGHTS 14 RACHER HEIGHTS 14 RACHER HEIGHTS 14 GAGE PARK 15 GAGE PARK 16 GAGE PARK 16 GAGE PARK 17 GAGE PARK 18 BRIGHTON PARK 18 BRIGHTON PARK 19 GAGE | Verified Unverified Verified Unverified Verified | 3/2/1995 |
| 17-31-229-041-0000 17-31-213-014-0000 16-36-203-017-0000 16-34-315-014-0000 19-22-108-012-0000 19-22-108-013-0000 19-22-108-0000 19-22-108-0000 19-22-108-0000 19-22-108-0000 19-22-108-013-0000 19-22-108-013-0000 19-22-108-013-0000 19-22-108-013-0000 19-22-108-013-0000 19-22-108-013-0000 19-22-108-013-0000 19-13-109-044-0000 19-13-109-044-0000 19-17-100-026-0000 19-17-100-026-0000 19-17-100-026-0000 19-11-117-047-0000 16-14-106-001-0000 19-112-215-002-0000 19-112-215-002-0000 19-12-216-018-0000 19-12-216-019-0000 19-12-216-019-0000 19-12-216-019-0000 19-12-216-019-0000 19-12-216-019-0000 19-12-216-019-0000 19-12-216-019-0000 19-12-216-019-0000 19-12-216-019-0000 19-12-216-019-0000 19-12-216-019-0000 19-12-216-019-0000 19-12-216-019-0000 19-12-216-020-0000 19-12-216-020-0000 19-12-216-020-0000 19-12-216-037-00000 19-12-216-037-00000 19-12-216-038-00000 19-12-216-038-00000 19-12-216-038-00000 19-12-216-038-00000 19-12-216-038-00000 19-12-218-038-00000 20-19-218-038-00000 20-19-218-038-00000 20-19-228-032-00000 20-18-212-0022-00000 20-18-212-0022-00000 20-18-212-0022-00000 20-18-212-0022-00000 20-18-212-0022-00000 20-18-212-0022-00000 20-18-212-0022-00000 20-18-212-0022-00000 20-18-212-0022-00000 20-18-212-0022-00000 20-18-212-0022-00000 20-18-212-0022-00000 20-18-212-0022-00000 20-18-212-0022-00000 20-18-212-0022-00000 20-18-212-0022-00000 20-18-212-0022-00000 20-18-212-0022-00000 20-18-212-0022-00000 20-18-212-0022-00000 20-18-212-0022-00000 20-18-212-0022-00000 20-18-212-0022-00000 20-18-212-0022-00000 20-18-212-0022-00000 20-18-212-0022-00000 20-18-212-0022-00000 20-18-212-0022-00000 20-18-212-0022-00000 20-18-212-0022-00000 20-18-212-000000000000000000000000000000 | 1644 W 35TH ST 1154 S ROBINSON ST 2438 W 34TH PL 2860 W CERMAK RD 6429 S CICERO AVE 6411 S CICERO AVE 6411 S CICERO AVE 6411 S CICERO AVE 6417 S CICERO AVE 6417 S CICERO AVE 6418 S CICERO AVE 6418 S CICERO AVE 6425 S CICERO AVE 6425 S CICERO AVE 6433 S CICERO AVE 65616 W 63RD PL 6427 S CICERO AVE 5601 S CICERO AVE 5602 W 63RD PL 6122 W 60TH ST 4259 W 55TH ST 3717 W 49TH ST 3953 S PULASKI RD 4712 S KEDZIE AVE 4910 S WESTERN AVE 4910 S WESTERN AVE 4915 S CAMPBELL AVE 4915 S CAMPBELL AVE 4263 W 45TH ST 4919 S CAMPBELL AVE 4263 W 45TH ST 4919 S CAMPBELL AVE 4925 S ARTESIAN AVE 4918 S WESTERN AVE 4918 S WESTERN AVE 4918 S WESTERN AVE 4918 S WESTERN AVE 4921 S ARTESIAN AVE 4918 S WESTERN AVE 4921 S ARTESIAN AVE 4921 S ARTESIAN AVE 4923 S ARTESIAN AVE 4923 S ARTESIAN AVE 4938 S WESTERN AVE 5016 S CHRISTIANA AVE 5038 W SATH ST 4516 S SPRINGFIELD AVE 6340 S WOOD ST 6448 S WOOD ST 6448 S WOOD ST 6448 S WOOD ST 6469 S HERMITAGE AVE 6500 S HERMITAGE AVE 6500 S HERMITAGE AVE | Owned by City Ow | RS-3 POS-2 RS-3 RS-3 RS-2 B1-1 B1-1 B1-1 B1-1 B1-1 B1-1 B1-1 B1 | 12 MCKINLEY PARK 12 MCKINLEY PARK 12 MCKINLEY PARK 12 MCKINLEY PARK 13 CLEARING 14 CLEARING 15 CLEARING 16 CLEARING 17 CLEARING 18 CLEARING 19 CLEARING 19 CLEARING 19 CLEARING 19 CLEARING 10 CLEARING 10 CLEARING 10 CLEARING 10 CLEARING 11 CLEARING 11 CLEARING 12 CLEARING 13 CLEARING 14 ARCHER HEIGHTS 14 ARCHER HEIGHTS 14 BRIGHTON PARK 14 GAGE PARK 15 GAGE PARK 16 GAGE PARK 17 GAGE PARK 18 GRIGHTON PARK 18 GAGE PARK 19 GAGE PARK 19 GAGE PARK 10 GAGE PARK 11 GAGE PARK 11 GAGE PARK 12 GAGE PARK 13 GAGE PARK 14 GAGE PARK 14 GAGE PARK 15 GAGE PARK 16 GAGE PARK 17 GAGE PARK 18 GAGE PARK 19 GAGE PARK 19 GAGE PARK 19 GAGE PARK 10 GAGE PARK 10 GAGE PARK 11 GAGE PARK 12 GAGE PARK 13 GAGE PARK 14 GAGE PARK 15 GAGE PARK 16 GAGE PARK 17 GAGE PARK 18 GAGE PARK 19 GAGE PARK 19 GAGE PARK 19 GAGE PARK 10 GAGE PARK 10 GAGE PARK 10 GAGE PARK 11 GAGE PARK 12 GAGE PARK 13 GAGE PARK 14 GAGE PARK 15 GAGE PARK 16 GAGE PARK 17 GAGE PARK 18 GAGE PARK 19 GAGE PARK 19 GAGE PARK 19 GAGE PARK 10 GAGE PARK 10 GAGE PARK 10 GAGE PARK 11 GAGE PARK 12 GAGE PARK 13 GAGE PARK 14 GAGE PARK 15 GAGE PARK 16 GAGE PARK 17 GAGE PARK 18 GAGE PARK 19 GAGE PARK 19 GAGE PARK 19 GAGE PARK 10 GAGE PARK 10 GAGE PARK 10 GAGE PARK 10 GAGE PARK 11 GAGE PARK 11 GAGE PARK 12 GAGE PARK 13 GAGE PARK 14 GAGE PARK 15 GAGE PARK 16 GAGE PARK 17 GAGE PARK 18 GAGE PARK 19 GAGE PARK 19 GAGE PARK 19 GAGE PARK 10 GAGE | Verified Unverified Verified Unverified Verified | 3/2/1995 |
| 17-31-229-041-0000 17-31-213-014-0000 18-36-203-017-0000 16-34-315-014-0000 19-22-108-012-0000 19-22-108-012-0000 19-22-108-0000 19-22-108-0000 19-22-108-0000 19-22-108-0000 19-22-108-010-0000 19-22-108-013-0000 19-22-108-013-0000 19-22-108-013-0000 19-22-108-013-0000 19-22-108-013-0000 19-22-108-013-0000 19-13-109-044-0000 19-17-100-026-0000 19-17-100-026-0000 19-17-308-041-0000 19-17-308-041-0000 19-17-308-041-0000 19-11-101-038-0000 19-11-215-002-0000 19-11-215-002-0000 19-12-215-002-0000 19-12-215-002-0000 19-12-215-002-0000 19-12-215-002-0000 19-12-215-002-0000 19-12-215-002-0000 19-12-215-002-0000 19-12-215-002-0000 19-12-216-021-0000 19-12-216-021-0000 19-12-216-021-0000 19-12-216-021-0000 19-12-216-021-0000 19-12-216-021-0000 19-12-216-021-0000 19-12-216-021-0000 19-12-216-021-0000 19-12-216-021-0000 19-12-216-021-0000 19-12-216-021-0000 19-12-216-021-0000 19-12-216-021-0000 19-12-10-02-0000 19-12-10-02-0000 19-12-10-02-0000 19-12-10-02-0000 19-12-10-02-0000 19-12-10-02-0000 19-12-10-02-0000 19-12-10-02-0000 19-12-10-02-0000 19-12-218-034-0000 20-19-211-041-0000 20-19-218-034-0000 20-19-218-034-0000 20-19-218-034-0000 20-18-411-032-0000 20-18-411-032-0000 20-18-411-032-0000 | 1644 W 35TH ST 3154 S ROBINSON ST 2438 W 34TH PL 2860 W CERMAK RD 6429 S CICERO AVE 6411 S CICERO AVE 6415 S CICERO AVE 6415 S CICERO AVE 6415 S CICERO AVE 6425 S CICERO AVE 6436 S CICERO AVE 6436 S CICERO AVE 6437 S CICERO AVE 6438 S CICERO AVE 6516 W 63RD PL 6427 S CICERO AVE 5601 S CICERO AVE 5602 W 63RD PL 6122 W 60TH ST 4259 W 55TH ST 3717 W 49TH ST 3953 S PULASKI RD 4712 S KEDZIE AVE 4910 S WESTERN AVE 4910 S WESTERN AVE 4915 S CAMPBELL AVE 4915 S CAMPBELL AVE 4915 S CAMPBELL AVE 4921 S WESTERN AVE 4921 S ATTESIAN AVE 4921 S ATTESIAN AVE 4921 S WESTERN AVE 4921 S WESTERN AVE 4921 S WESTERN AVE 4931 S WESTERN AVE 4932 S ARTESIAN AVE 5227 S CICERO AVE 5234 S ARTESIAN AVE 5263 C S CHERNITAGE AVE 5364 S WOOD ST 6448 S WOOD ST 6463 S HERMITAGE AVE 5602 S HERMITAGE AVE 5603 S HERMITAGE AVE | Owned by City | RS-3 POS-2 RS-3 B3-2 B1-1 B1-1 B1-1 B1-1 B1-1 B1-1 B1-1 B1 | 12 MCKINLEY PARK 12 MCKINLEY PARK 12 MCKINLEY PARK 12 MCKINLEY PARK 13 CLEARING 14 CLEARING 15 CLEARING 16 CLEARING 17 CLEARING 18 CLEARING 19 CLEARING 19 CLEARING 19 CLEARING 10 CLEARING 10 CLEARING 10 CLEARING 10 CLEARING 11 CLEARING 11 CLEARING 12 CLEARING 13 CLEARING 14 ARCHER HEIGHTS 14 ARCHER HEIGHTS 14 BRIGHTON PARK 14 GAGE PARK 15 GAGE PARK 16 GAGE PARK 17 GAGE PARK 18 GAGE PARK 19 GAGE PARK 19 GAGE PARK 19 GAGE PARK 19 GAGE PARK 10 GAGE PARK 10 GAGE PARK 11 GAGE PARK 12 GAGE PARK 13 GAGE PARK 14 GAGE PARK 14 GAGE PARK 15 GAGE PARK 16 GAGE PARK 17 GAGE PARK 18 GAGE PARK 19 GAGE PARK 10 GAGE PAR | Verified Unverified Verified Unverified Verified | 3/2/1995 |
| 17-31-229-041-0000 17-31-213-014-0000 16-36-203-017-0000 16-34-315-014-0000 19-22-108-012-0000 19-22-108-013-0000 19-22-108-0000 19-22-108-0000 19-22-108-0000 19-22-108-0000 19-22-108-013-0000 19-22-108-013-0000 19-22-108-013-0000 19-22-108-013-0000 19-22-108-013-0000 19-22-108-013-0000 19-22-108-013-0000 19-13-109-044-0000 19-13-109-044-0000 19-17-100-026-0000 19-17-100-026-0000 19-17-100-026-0000 19-11-117-047-0000 16-14-106-001-0000 19-112-215-002-0000 19-112-215-002-0000 19-12-216-018-0000 19-12-216-019-0000 19-12-216-019-0000 19-12-216-019-0000 19-12-216-019-0000 19-12-216-019-0000 19-12-216-019-0000 19-12-216-019-0000 19-12-216-019-0000 19-12-216-019-0000 19-12-216-019-0000 19-12-216-019-0000 19-12-216-019-0000 19-12-216-019-0000 19-12-216-020-0000 19-12-216-020-0000 19-12-216-020-0000 19-12-216-037-00000 19-12-216-037-00000 19-12-216-038-00000 19-12-216-038-00000 19-12-216-038-00000 19-12-216-038-00000 19-12-216-038-00000 19-12-218-038-00000 20-19-218-038-00000 20-19-218-038-00000 20-19-228-032-00000 20-18-212-0022-00000 20-18-212-0022-00000 20-18-212-0022-00000 20-18-212-0022-00000 20-18-212-0022-00000 20-18-212-0022-00000 20-18-212-0022-00000 20-18-212-0022-00000 20-18-212-0022-00000 20-18-212-0022-00000 20-18-212-0022-00000 20-18-212-0022-00000 20-18-212-0022-00000 20-18-212-0022-00000 20-18-212-0022-00000 20-18-212-0022-00000 20-18-212-0022-00000 20-18-212-0022-00000 20-18-212-0022-00000 20-18-212-0022-00000 20-18-212-0022-00000 20-18-212-0022-00000 20-18-212-0022-00000 20-18-212-0022-00000 20-18-212-0022-00000 20-18-212-0022-00000 20-18-212-0022-00000 20-18-212-0022-00000 20-18-212-0022-00000 20-18-212-0022-00000 20-18-212-000000000000000000000000000000 | 1644 W 35TH ST 1154 S ROBINSON ST 2438 W 34TH PL 2860 W CERMAK RD 6429 S CICERO AVE 6411 S CICERO AVE 6411 S CICERO AVE 6411 S CICERO AVE 6417 S CICERO AVE 6417 S CICERO AVE 6418 S CICERO AVE 6418 S CICERO AVE 6425 S CICERO AVE 6425 S CICERO AVE 6433 S CICERO AVE 65616 W 63RD PL 6427 S CICERO AVE 5601 S CICERO AVE 5602 W 63RD PL 6122 W 60TH ST 4259 W 55TH ST 3717 W 49TH ST 3953 S PULASKI RD 4712 S KEDZIE AVE 4910 S WESTERN AVE 4910 S WESTERN AVE 4915 S CAMPBELL AVE 4915 S CAMPBELL AVE 4263 W 45TH ST 4919 S CAMPBELL AVE 4263 W 45TH ST 4919 S CAMPBELL AVE 4925 S ARTESIAN AVE 4918 S WESTERN AVE 4918 S WESTERN AVE 4918 S WESTERN AVE 4918 S WESTERN AVE 4921 S ARTESIAN AVE 4918 S WESTERN AVE 4921 S ARTESIAN AVE 4921 S ARTESIAN AVE 4923 S ARTESIAN AVE 4923 S ARTESIAN AVE 4938 S WESTERN AVE 5016 S CHRISTIANA AVE 5038 W SATH ST 4516 S SPRINGFIELD AVE 6340 S WOOD ST 6448 S WOOD ST 6448 S WOOD ST 6448 S WOOD ST 6469 S HERMITAGE AVE 6500 S HERMITAGE AVE 6500 S HERMITAGE AVE | Owned by City Ow | RS-3 POS-2 RS-3 RS-3 RS-2 B1-1 B1-1 B1-1 B1-1 B1-1 B1-1 B1-1 B1 | 12 MCKINLEY PARK 12 MCKINLEY PARK 12 MCKINLEY PARK 12 MCKINLEY PARK 13 CLEARING 14 CLEARING 15 CLEARING 16 CLEARING 17 CLEARING 18 CLEARING 19 CLEARING 19 CLEARING 19 CLEARING 19 CLEARING 10 CLEARING 10 CLEARING 10 CLEARING 10 CLEARING 11 CLEARING 11 CLEARING 12 CLEARING 13 CLEARING 14 ARCHER HEIGHTS 14 ARCHER HEIGHTS 14 BRIGHTON PARK 14 GAGE PARK 15 GAGE PARK 16 GAGE PARK 17 GAGE PARK 18 GRIGHTON PARK 18 GAGE PARK 19 GAGE PARK 19 GAGE PARK 10 GAGE PARK 11 GAGE PARK 11 GAGE PARK 12 GAGE PARK 13 GAGE PARK 14 GAGE PARK 14 GAGE PARK 15 GAGE PARK 16 GAGE PARK 17 GAGE PARK 18 GAGE PARK 19 GAGE PARK 19 GAGE PARK 19 GAGE PARK 10 GAGE PARK 10 GAGE PARK 11 GAGE PARK 12 GAGE PARK 13 GAGE PARK 14 GAGE PARK 15 GAGE PARK 16 GAGE PARK 17 GAGE PARK 18 GAGE PARK 19 GAGE PARK 19 GAGE PARK 19 GAGE PARK 10 GAGE PARK 10 GAGE PARK 10 GAGE PARK 11 GAGE PARK 12 GAGE PARK 13 GAGE PARK 14 GAGE PARK 15 GAGE PARK 16 GAGE PARK 17 GAGE PARK 18 GAGE PARK 19 GAGE PARK 19 GAGE PARK 19 GAGE PARK 10 GAGE PARK 10 GAGE PARK 10 GAGE PARK 11 GAGE PARK 12 GAGE PARK 13 GAGE PARK 14 GAGE PARK 15 GAGE PARK 16 GAGE PARK 17 GAGE PARK 18 GAGE PARK 19 GAGE PARK 19 GAGE PARK 19 GAGE PARK 10 GAGE PARK 10 GAGE PARK 10 GAGE PARK 10 GAGE PARK 11 GAGE PARK 11 GAGE PARK 12 GAGE PARK 13 GAGE PARK 14 GAGE PARK 15 GAGE PARK 16 GAGE PARK 17 GAGE PARK 18 GAGE PARK 19 GAGE PARK 19 GAGE PARK 19 GAGE PARK 10 GAGE | Verified Unverified Verified Unverified Verified | 3/2/1995 |

| 20-18-403-002-0000 | 1825 W 59TH ST | Owned by City - | B1-1 | 15 WEST ENGLEWOOD | Unverified | |
|--------------------|-----------------------|-----------------|--------|--------------------------------------|--------------------|--------------|
| 20-18-428-033-0000 | 1752 W 63RD ST | Owned by City - | RS-3 | 15 WEST ENGLEWOOD | Unverified | |
| 20-18-428-039-0000 | 1736 W 63RD ST | Owned by City - | RS-3 | 15 WEST ENGLEWOOD | Unverified | |
| 20-18-208-003-0000 | 5607 S DAMEN AVE | Owned by City - | B1-1 | 15 WEST ENGLEWOOD | Unverified | |
| 20-18-427-001-0000 | 6201 S HONORE ST | Owned by City - | RS-3 | 15 WEST ENGLEWOOD | Unverified | |
| 20-18-427-040-0000 | 1814 W 63RD ST | Owned by City - | RS-3 | 15 WEST ENGLEWOOD | Unverified | |
| 20-19-223-031-0000 | 6526 S ASHLAND AVE | Owned by City - | C1-2 | 15 WEST ENGLEWOOD | Verified | 7/31/1992 - |
| 20-19-216-036-0000 | 6538 S WINCHESTER AVE | Owned by City - | RS-3 | 15 WEST ENGLEWOOD | Unverified | |
| 20-19-203-007-0000 | 1805 W 63RD ST | Owned by City - | RS-3 | 15 WEST ENGLEWOOD | Unverified | = = |
| 19-13-208-021-0000 | 5600 S MAPLEWOOD AVE | Owned by City - | RS-3 | 15 GAGE PARK | Verified | 6/6/1989 - |
| 20-18-426-041-0000 | 1840 W 63RD ST | Owned by City - | RS-3 | 15 WEST ENGLEWOOD | Verified | 4/24/2001 - |
| 20-07-106-003-0000 | 2245 W 48TH PL | Owned by City - | M2-2 | 15 NEW CITY | Unverified | = = |
| 20-06-403-001-0000 | 4301 S WOOD ST | Owned by City - | RT-4 | 15 NEW CITY | Verified | 10/6/1994 - |
| 20-18-412-037-0000 | 1756 W 61ST ST | Owned by City - | RT-4 | 15 WEST ENGLEWOOD | Unverified | |
| 20-18-414-028-0000 | 6030 S MARSHFIELD AVE | Owned by City - | RS-3 | 15 WEST ENGLEWOOD | Unverified | |
| 20-18-226-029-0000 | 1856 W 59TH ST | Owned by City - | M1-1 | 15 WEST ENGLEWOOD | Unverified | |
| 20-18-404-037-0000 | 5934 S HERMITAGE AVE | Owned by City - | RS-3 | 15 WEST ENGLEWOOD | Unverified | |
| 20-18-208-002-0000 | 5603 S DAMEN AVE | Owned by City - | B1-1 | 15 WEST ENGLEWOOD | Unverified | |
| 20-18-426-038-0000 | 1848 W 63RD ST | Owned by City - | RS-3 | 15 WEST ENGLEWOOD | Unverified | |
| 20-18-427-043-0000 | 1808 W 63RD ST | Owned by City - | RS-3 | 15 WEST ENGLEWOOD | Unverified | _ |
| 20-19-229-002-0000 | 6603 S HERMITAGE AVE | Owned by City - | RS-3 | 15 WEST ENGLEWOOD | Unverified | |
| 20-19-204-015-0000 | 6337 S WOOD ST | Owned by City - | RS-3 | 15 WEST ENGLEWOOD | Unverified | |
| 20-18-426-033-0000 | 6240 S HONORE ST | Owned by City - | RS-3 | 15 WEST ENGLEWOOD | Partially Verified | 12/27/2005 - |
| 20-18-226-002-0000 | 1855 W 58TH ST | Owned by City - | RS-3 | 15 WEST ENGLEWOOD | Verified | 3/5/2012 - |
| 20-19-220-008-0000 | 6525 S WOOD ST | Owned by City - | RS-3 | 15 WEST ENGLEWOOD | Verified | 1/12/1995 - |
| 20-07-203-022-0000 | 4749 S HONORE ST | Owned by City - | RS-3 | 15 NEW CITY | Unverified | |
| 20-06-408-035-0000 | 4424 S WOOD ST | Owned by City - | RS-3 | 15 NEW CITY | Unverified | |
| 20-06-408-037-0000 | 4428 S WOOD ST | Owned by City - | RS-3 | 15 NEW CITY | Unverified | - |
| 20-18-413-014-0000 | 6035 S HERMITAGE AVE | Owned by City - | RS-3 | 15 WEST ENGLEWOOD | Partially Verified | 4/9/1999 - |
| 19-12-209-014-0000 | 2512 W 48TH ST | Owned by City - | RM-4.5 | 15 BRIGHTON PARK | Verified | 3/31/1992 - |
| 20-19-206-009-0000 | 1633 W 63RD ST | Owned by City - | RS-3 | 15 WEST ENGLEWOOD | Verified | 1/27/1999 - |
| 19-01-301-012-0000 | 4363 S TROY ST | Owned by City - | RS-3 | 15 BRIGHTON PARK | Verified | 6/30/1980 - |
| 20-18-219-007-0000 | 5719 S HONORE ST | Owned by City - | RS-3 | 15 WEST ENGLEWOOD | Unverified | |
| 20-18-420-011-0000 | 6127 S WOOD ST | Owned by City - | RS-3 | 15 WEST ENGLEWOOD | Unverified | - |
| 20-18-420-011-0000 | 6138 S HERMITAGE AVE | Owned by City - | RS-3 | 15 WEST ENGLEWOOD 15 WEST ENGLEWOOD | Unverified | - |
| 20-18-401-001-0000 | 1925 W 59TH ST | Owned by City - | C1-1 | 15 WEST ENGLEWOOD | Unverified | |
| 20-18-208-005-0000 | 5615 S DAMEN AVE | Owned by City - | B1-1 | 15 WEST ENGLEWOOD | Unverified | - |
| | 5601 S WOLCOTT AVE | | RS-3 | 15 WEST ENGLEWOOD | Unverified | |
| 20-18-210-001-0000 | 5603 S HERMITAGE AVE | Owned by City - | | | | - |
| 20-18-213-002-0000 | | Owned by City - | RS-3 | 15 WEST ENGLEWOOD | Unverified | - |
| 20-18-427-004-0000 | 6209 S HONORE ST | Owned by City - | RS-3 | 15 WEST ENGLEWOOD | Unverified | - |
| 20-18-427-010-0000 | 6225 S HONORE ST | Owned by City - | RS-3 | 15 WEST ENGLEWOOD | Unverified | - |
| 20-18-427-041-0000 | 1812 W 63RD ST | Owned by City - | RS-3 | 15 WEST ENGLEWOOD | Unverified | - |
| 20-19-211-026-0000 | 6408 S WOOD ST | Owned by City - | RS-3 | 15 WEST ENGLEWOOD | Unverified | - |
| 20-19-215-029-0000 | 6422 S ASHLAND AVE | Owned by City - | C1-2 | 15 WEST ENGLEWOOD | Unverified | - |
| 20-18-428-012-0000 | 6235 S WOOD ST | Owned by City - | RS-3 | 15 WEST ENGLEWOOD | Verified | 11/21/2005 - |
| 20-18-415-011-0000 | 6035 S MARSHFIELD AVE | Owned by City - | RS-3 | 15 WEST ENGLEWOOD | Verified | 8/19/2011 - |
| 20-18-425-018-0000 | 6200 S WOLCOTT AVE | Owned by City - | RS-3 | 15 WEST ENGLEWOOD | Unverified | = = |
| 20-18-427-026-0000 | 6220 S WOOD ST | Owned by City - | RS-3 | 15 WEST ENGLEWOOD | Unverified | - |
| 20-18-427-033-0000 | 6238 S WOOD ST | Owned by City - | RS-3 | 15 WEST ENGLEWOOD | Unverified | - |
| 20-19-223-032-0000 | 6528 S ASHLAND AVE | Owned by City - | C1-2 | 15 WEST ENGLEWOOD | Verified | 5/5/2005 - |
| 20-18-425-044-0000 | 6217 S WINCHESTER AVE | Owned by City - | RS-3 | 15 WEST ENGLEWOOD | Verified | 1/20/2017 - |
| 20-18-424-022-0000 | 6226 S WINCHESTER AVE | Owned by City - | RS-3 | 15 WEST ENGLEWOOD | Verified | 9/20/1984 - |
| 20-19-226-021-0000 | 6610 S HONORE ST | Owned by City - | RS-3 | 15 WEST ENGLEWOOD | Verified | 8/5/1986 - |
| 20-19-202-008-0000 | 1839 W 63RD ST | Owned by City - | RS-3 | 15 WEST ENGLEWOOD | Partially Verified | |
| 20-18-425-041-0000 | 1906 W 63RD ST | Owned by City - | RS-3 | 15 WEST ENGLEWOOD | Verified | 10/1/1982 - |
| 20-18-420-043-0000 | 6148 S HERMITAGE AVE | Owned by City - | RS-3 | 15 WEST ENGLEWOOD | Unverified | = = |
| 20-18-420-046-0000 | 6154 S HERMITAGE AVE | Owned by City - | RS-3 | 15 WEST ENGLEWOOD | Unverified | |
| 20-18-404-038-0000 | 5938 S HERMITAGE AVE | Owned by City - | RS-3 | 15 WEST ENGLEWOOD | Unverified | |
| 20-18-428-035-0000 | 1746 W 63RD ST | Owned by City - | RS-3 | 15 WEST ENGLEWOOD | Unverified | _ |
| 20-18-425-004-0000 | 6211 S WINCHESTER AVE | Owned by City - | RS-3 | 15 WEST ENGLEWOOD | Verified | 12/15/1995 - |
| 20-19-203-027-0000 | 6324 S WOOD ST | Owned by City - | RS-3 | 15 WEST ENGLEWOOD | Unverified | |
| 20-18-428-027-0000 | 6234 S HERMITAGE AVE | Owned by City - | RS-3 | 15 WEST ENGLEWOOD | Verified | 3/19/1991 - |
| 20-18-426-045-0000 | 1834 W 63RD ST | Owned by City - | RS-3 | 15 WEST ENGLEWOOD | Verified | 4/15/2005 - |
| 20-18-429-041-0000 | 1706 W 63RD ST | Owned by City - | RS-3 | 15 WEST ENGLEWOOD | Verified | 12/17/1973 - |
| 20-07-106-004-0000 | 2316 W 48TH PL | Owned by City - | M2-2 | 15 NEW CITY | Unverified | |
| 20-06-408-001-0000 | 4401 S HONORE ST | Owned by City - | RT-4 | 15 NEW CITY | Unverified | |
| 20-18-425-040-0000 | 1904 W 63RD ST | Owned by City - | RS-3 | 15 WEST ENGLEWOOD | Verified | 10/1/1982 - |
| 20-18-426-039-0000 | 1846 W 63RD ST | Owned by City - | RS-3 | 15 WEST ENGLEWOOD | Verified | 2/5/2002 - |
| 20-18-428-034-0000 | 1750 W 63RD ST | Owned by City - | RS-3 | 15 WEST ENGLEWOOD | Unverified | - |
| 20-18-430-034-0000 | 1644 W 63RD ST | Owned by City - | RS-3 | 15 WEST ENGLEWOOD | Unverified | - |
| 20-18-425-017-0000 | 6243 S WINCHESTER AVE | Owned by City - | RS-3 | 15 WEST ENGLEWOOD | Unverified | _ |
| 20-18-426-036-0000 | 1852 W 63RD ST | Owned by City - | RS-3 | 15 WEST ENGLEWOOD | Unverified | _ |
| 20-19-204-027-0000 | 6324 S HERMITAGE AVE | Owned by City - | RS-3 | 15 WEST ENGLEWOOD | Verified | 11/21/2005 - |
| 20-18-402-040-0000 | 5942 S HONORE ST | Owned by City - | RS-3 | 15 WEST ENGLEWOOD | Unverified | |
| 20-07-111-019-0000 | 4847 S SEELEY AVE | Owned by City - | RS-3 | 15 NEW CITY | Unverified | - |
| 20-18-110-019-0000 | 5606 S HOYNE AVE | Owned by City - | RS-3 | 15 WEST ENGLEWOOD | Verified | 12/10/2010 - |
| 20-19-206-031-0000 | 6326 S MARSHFIELD AVE | Owned by City - | RS-3 | 15 WEST ENGLEWOOD | Verified | 5/19/1994 - |
| 20-18-429-032-0000 | 6236 S PAULINA ST | Owned by City - | RS-3 | 15 WEST ENGLEWOOD | Verified | 7/13/2010 - |
| 20-18-217-038-0000 | 5750 S WOLCOTT AVE | Owned by City - | RS-3 | 15 WEST ENGLEWOOD | Unverified | |
| 20-18-406-018-0000 | 5933 S PAULINA ST | Owned by City - | RS-3 | 15 WEST ENGLEWOOD | Unverified | - |
| 20-18-229-010-0000 | 5502 S PAULINA ST | Owned by City - | RT-4 | 15 WEST ENGLEWOOD | Unverified | - |
| 20-18-403-033-0000 | 5930 S WOOD ST | Owned by City - | RS-3 | 15 WEST ENGLEWOOD | Unverified | - |
| 20-18-424-032-0000 | 1948 W 63RD ST | Owned by City - | RS-3 | 15 WEST ENGLEWOOD | Unverified | - |
| 20-18-427-038-0000 | 1818 W 63RD ST | Owned by City - | RS-3 | 15 WEST ENGLEWOOD | Unverified | - |
| 20-18-427-039-0000 | 1816 W 63RD ST | Owned by City - | RS-3 | 15 WEST ENGLEWOOD | Unverified | - |
| 20-19-218-011-0000 | 6533 S WOLCOTT AVE | Owned by City - | RS-3 | 15 WEST ENGLEWOOD | Unverified | - |
| 19-01-419-032-0000 | 4526 S ROCKWELL ST | Owned by City - | RS-3 | 15 BRIGHTON PARK | Verified | 9/15/1995 - |
| 20-19-200-020-0000 | 6353 S DAMEN AVE | Owned by City - | RS-3 | 15 WEST ENGLEWOOD | Verified | 7/27/2010 - |
| 20-19-227-011-0000 | 6633 S HONORE ST | Owned by City - | RS-3 | 15 WEST ENGLEWOOD | Verified | 4/25/2002 - |
| 20-19-208-048-0000 | 1949 W 64TH ST | Owned by City - | RS-3 | 15 WEST ENGLEWOOD | Verified | 8/17/2007 - |
| 20-18-409-012-0000 | 6029 S WINCHESTER AVE | Owned by City - | RS-3 | 15 WEST ENGLEWOOD | Verified | 7/24/1978 - |
| 20-18-411-015-0000 | 6037 S HONORE ST | Owned by City - | RS-3 | 15 WEST ENGLEWOOD | Unverified | |
| 20-18-418-018-0000 | 6141 S WOLCOTT AVE | Owned by City - | RS-3 | 15 WEST ENGLEWOOD | Unverified | _ |
| 20-18-430-035-0000 | 1638 W 63RD ST | Owned by City - | RS-3 | 15 WEST ENGLEWOOD | Unverified | _ |
| 20-18-427-042-0000 | 1810 W 63RD ST | Owned by City - | RS-3 | 15 WEST ENGLEWOOD | Unverified | _ |
| 20-19-201-010-0000 | 1901 W 63RD ST | Owned by City - | RS-3 | 15 WEST ENGLEWOOD | Verified | 2/26/2002 - |
| 20-19-218-015-0000 | 6545 S WOLCOTT AVE | Owned by City - | RS-3 | 15 WEST ENGLEWOOD | Unverified | |
| 20-19-202-019-0000 | 6339 S WOLCOTT AVE | Owned by City - | RS-3 | 15 WEST ENGLEWOOD | Unverified | _ |
| 20-18-409-014-0000 | 6033 S WINCHESTER AVE | Owned by City - | RS-3 | 15 WEST ENGLEWOOD | Partially Verified | _ |
| 20-18-414-035-0000 | 1654 W 61ST ST | Owned by City - | RS-3 | 15 WEST ENGLEWOOD | Partially Verified | _ |
| 20-18-424-028-0000 | 6242 S WINCHESTER AVE | Owned by City - | RS-3 | 15 WEST ENGLEWOOD | Partially Verified | - |
| | | .,, | - | | , | |
| | | | | | | |

| 20-19-202-035-0000 | 6346 S HONORE ST | Owned by City | - | RS-3 | 15 WEST ENGLEWOOD | Unverified | - | - |
|-----------------------------------------------------------------------------------------------------------------------------------------------------------------------------------------------|------------------------------------------------------------------------------------------------------------------------------------------------------------------------------------------------------------------------------------------|-----------------------------------------------------------------------------------------------------------------------------------------------------------------------------------------------------------------------------------------------|---------------------------------|--------------------------------------------------------------------------------------|-------------------------------------------------------------------------------------------------------------------------------------------------------------------------------------------------------------------------------------------------------------|--------------------------------------------------------------------------------------------------------------------------------------------------------|---------------------------------------|---|
| 20-18-112-019-0000 | 5604 S DAMEN AVE | Owned by City | - | RS-3 | 15 WEST ENGLEWOOD | Unverified | - | - |
| 20-18-212-034-0000 | 5628 S HERMITAGE AVE | Owned by City | - | RS-3 | 15 WEST ENGLEWOOD | Unverified | - | - |
| 20-18-425-029-0000 | 6228 S WOLCOTT AVE | | - | RS-3 | 15 WEST ENGLEWOOD | Unverified | - | - |
| 20-19-208-036-0000 | 6436 S WINCHESTER AVE | | _ | RS-3 | 15 WEST ENGLEWOOD | Unverified | _ | _ |
| 20-18-428-026-0000 | 6232 S HERMITAGE AVE | | _ | RS-3 | 15 WEST ENGLEWOOD | Unverified | | |
| | | | - | | | | - | - |
| 20-19-218-007-0000 | 6519 S WOLCOTT AVE | Owned by City | - | RS-3 | 15 WEST ENGLEWOOD | Unverified | - | - |
| 20-19-222-015-0000 | 6543 S PAULINA ST | Owned by City | - | RS-3 | 15 WEST ENGLEWOOD | Unverified | - | - |
| 20-18-213-014-0000 | 5631 S HERMITAGE AVE | Owned by City | - | RS-3 | 15 WEST ENGLEWOOD | Partially Verified | - | - |
| 20-19-201-012-0000 | 6319 S WINCHESTER AVE | Owned by City | - | RS-3 | 15 WEST ENGLEWOOD | Unverified | - | - |
| 20-18-212-015-0000 | 5639 S WOOD ST | Owned by City | - | RS-3 | 15 WEST ENGLEWOOD | Unverified | - | - |
| 20-19-206-038-0000 | 6344 S MARSHFIELD AVE | Owned by City | - | RS-3 | 15 WEST ENGLEWOOD | Unverified | - | - |
| 20-18-418-038-0000 | 6134 S HONORE ST | Owned by City | - | RS-3 | 15 WEST ENGLEWOOD | Partially Verified | - | _ |
| 20-18-427-013-0000 | 6233 S HONORE ST | | _ | RS-3 | 15 WEST ENGLEWOOD | Unverified | _ | _ |
| 20-19-202-002-0000 | 1855 W 63RD ST | Owned by City | _ | RS-3 | 15 WEST ENGLEWOOD | Unverified | _ | _ |
| 20-19-212-016-0000 | | | | | | Unverified | | |
| | 6449 S WOOD ST | Owned by City | - | RS-3 | 15 WEST ENGLEWOOD | | - | - |
| 20-18-411-012-0000 | 6031 S HONORE ST | Owned by City | - | RS-3 | 15 WEST ENGLEWOOD | Unverified | - | - |
| 20-18-411-009-0000 | 6023 S HONORE ST | | - | RS-3 | 15 WEST ENGLEWOOD | Partially Verified | - | - |
| 20-18-424-033-0000 | 1946 W 63RD ST | Owned by City | - | RS-3 | 15 WEST ENGLEWOOD | Partially Verified | - | - |
| 20-18-419-026-0000 | 6108 S WOOD ST | Owned by City | - | RS-3 | 15 WEST ENGLEWOOD | Unverified | - | - |
| 20-19-206-003-0000 | 1649 W 63RD ST | Owned by City | - | RS-3 | 15 WEST ENGLEWOOD | Partially Verified | - | - |
| 20-19-221-013-0000 | 6539 S HERMITAGE AVE | Owned by City | - | RS-3 | 15 WEST ENGLEWOOD | Unverified | - | - |
| 20-18-112-021-0000 | 5610 S DAMEN AVE | Owned by City | - | RS-3 | 15 WEST ENGLEWOOD | Unverified | - | _ |
| 20-18-420-044-0000 | 6150 S HERMITAGE AVE | Owned by City | _ | RS-3 | 15 WEST ENGLEWOOD | Partially Verified | - | |
| 20-18-112-031-0000 | 5636 S DAMEN AVE | Owned by City | _ | RS-3 | 15 WEST ENGLEWOOD | Unverified | _ | _ |
| 20-18-405-020-0000 | 5941 S HERMITAGE AVE | Owned by City | | RS-3 | 15 WEST ENGLEWOOD | Unverified | | |
| | | | - | | | | - | - |
| 20-18-410-027-0000 | 6008 S HONORE ST | | - | RS-3 | 15 WEST ENGLEWOOD | Partially Verified | - | - |
| 20-19-209-004-0000 | 6409 S WINCHESTER AVE | Owned by City | - | RS-3 | 15 WEST ENGLEWOOD | Partially Verified | - | - |
| 20-18-221-017-0000 | 5741 S HERMITAGE AVE | Owned by City | - | RS-3 | 15 WEST ENGLEWOOD | Partially Verified | - | - |
| 20-18-429-004-0000 | 6209 S HERMITAGE AVE | Owned by City | - | RS-3 | 15 WEST ENGLEWOOD | Unverified | - | - |
| 20-18-404-012-0000 | 5919 S WOOD ST | Owned by City | - | RS-3 | 15 WEST ENGLEWOOD | Unverified | - | - |
| 20-18-430-029-0000 | 6234 S MARSHFIELD AVE | Owned by City | - | RS-3 | 15 WEST ENGLEWOOD | Partially Verified | - | - |
| 20-18-200-012-0000 | 5529 S DAMEN AVE | Owned by City | - | B1-1 | 15 WEST ENGLEWOOD | Partially Verified | - | _ |
| 20-18-217-024-0000 | 5710 S WOLCOTT AVE | | _ | RS-3 | 15 WEST ENGLEWOOD | Unverified | _ | _ |
| 20-19-206-006-0000 | | | _ | RS-3 | 15 WEST ENGLEWOOD | Unverified | | |
| | 1645 W 63RD ST | | - | | 15 WEST ENGLEWOOD | | - | - |
| 20-19-202-001-0000 | 1857 W 63RD ST | Owned by City | - | RS-3 | | Unverified | - | - |
| 20-18-419-037-0000 | 6136 S WOOD ST | Owned by City | - | RS-3 | 15 WEST ENGLEWOOD | Unverified | - | - |
| 20-18-116-035-0000 | 5754 S HOYNE AVE | Owned by City | - | RS-3 | 15 WEST ENGLEWOOD | Unverified | - | - |
| 20-18-403-007-0000 | 1811 W 59TH ST | Owned by City | - | RS-3 | 15 WEST ENGLEWOOD | Unverified | - | - |
| 20-19-227-020-0000 | 6600 S WOOD ST | Owned by City | - | RS-3 | 15 WEST ENGLEWOOD | Partially Verified | - | - |
| 20-19-201-033-0000 | 6340 S WOLCOTT AVE | Owned by City | - | RS-3 | 15 WEST ENGLEWOOD | Unverified | - | - |
| 20-19-203-002-0000 | 1819 W 63RD ST | Owned by City | - | RS-3 | 15 WEST ENGLEWOOD | Unverified | - | - |
| 20-19-202-005-0000 | 1845 W 63RD ST | | _ | RS-3 | 15 WEST ENGLEWOOD | Unverified | = | _ |
| 20-19-204-031-0000 | 6332 S HERMITAGE AVE | Owned by City | _ | RS-3 | 15 WEST ENGLEWOOD | Partially Verified | _ | _ |
| 20-18-229-011-0000 | 5804 S PAULINA ST | | | RS-3 | 15 WEST ENGLEWOOD | Unverified | | |
| | | Owned by City | - | | | | - | - |
| 20-19-202-004-0000 | 1849 W 63RD ST | Owned by City | - | RS-3 | 15 WEST ENGLEWOOD | Unverified | - | - |
| 20-18-418-002-0000 | 6103 S WOLCOTT AVE | | - | RS-3 | 15 WEST ENGLEWOOD | Partially Verified | - | - |
| 20-18-422-004-0000 | 6109 S PAULINA ST | Owned by City | - | RS-3 | 15 WEST ENGLEWOOD | Partially Verified | - | - |
| 20-19-204-012-0000 | 6331 S WOOD ST | Owned by City | - | RS-3 | 15 WEST ENGLEWOOD | Unverified | - | - |
| 20-18-427-006-0000 | 6213 S HONORE ST | Owned by City | - | RS-3 | 15 WEST ENGLEWOOD | Partially Verified | - | - |
| 20-19-212-026-0000 | 6418 S HERMITAGE AVE | Owned by City | - | RS-3 | 15 WEST ENGLEWOOD | Partially Verified | - | - |
| 20-19-223-033-0000 | 6532 S ASHLAND AVE | Owned by City | _ | C1-2 | 15 WEST ENGLEWOOD | Partially Verified | = | _ |
| 20-18-404-001-0000 | 1757 W 59TH ST | Owned by City | _ | RS-3 | 15 WEST ENGLEWOOD | Unverified | _ | _ |
| 20-18-411-014-0000 | 6035 S HONORE ST | | _ | RS-3 | 15 WEST ENGLEWOOD | Unverified | | |
| | | | - | RS-3 | | | - | - |
| 20-18-428-036-0000 | 1744 W 63RD ST | Owned by City | - | | 15 WEST ENGLEWOOD | Partially Verified | - | - |
| 20-19-206-023-0000 | 6349 S PAULINA ST | | - | RS-3 | 15 WEST ENGLEWOOD | Partially Verified | - | - |
| 20-18-426-015-0000 | 6239 S WOLCOTT AVE | Owned by City | - | RS-3 | 15 WEST ENGLEWOOD | Unverified | - | - |
| 20-18-422-011-0000 | 6129 S PAULINA ST | Owned by City | - | RS-3 | 15 WEST ENGLEWOOD | Unverified | - | - |
| 20-18-412-006-0000 | 6015 S WOOD ST | Owned by City | - | RS-3 | 15 WEST ENGLEWOOD | Unverified | - | - |
| 20-18-428-030-0000 | 6240 S HERMITAGE AVE | Owned by City | - | RS-3 | 15 WEST ENGLEWOOD | Unverified | - | - |
| 20-19-211-024-0000 | 6404 S WOOD ST | Owned by City | - | RS-3 | 15 WEST ENGLEWOOD | Unverified | - | _ |
| 20-19-227-004-0000 | 6613 S HONORE ST | Owned by City | _ | RS-3 | 15 WEST ENGLEWOOD | Unverified | = | _ |
| 20-18-430-021-0000 | 6224 S MARSHFIELD AVE | Owned by City | _ | RS-3 | 15 WEST ENGLEWOOD | Partially Verified | _ | _ |
| | | | | RS-3 | 15 WEST ENGLEWOOD | | | |
| 20-19-205-012-0000 | 6323 S HERMITAGE AVE | Owned by City | - | | | Partially Verified | - | - |
| 20-18-412-036-0000 | 6042 S HERMITAGE AVE | Owned by City | - | RS-3 | 15 WEST ENGLEWOOD | Partially Verified | - | - |
| 20-18-429-036-0000 | 1724 W 63RD ST | Owned by City | - | RS-3 | 15 WEST ENGLEWOOD | Partially Verified | - | - |
| 20-18-419-012-0000 | 6129 S HONORE ST | Owned by City | - | RS-3 | 15 WEST ENGLEWOOD | Unverified | - | - |
| 20-19-211-035-0000 | 6432 S WOOD ST | Owned by City | - | RS-3 | 15 WEST ENGLEWOOD | Unverified | - | - |
| 20-18-405-008-0000 | 1707 W 59TH ST | Owned by City | - | RS-3 | 15 WEST ENGLEWOOD | Partially Verified | - | - |
| 20-18-404-028-0000 | 5957 S WOOD ST | Owned by City | - | RS-3 | 15 WEST ENGLEWOOD | Unverified | - | - |
| 20-19-231-034-0000 | 6600 S ASHLAND AVE | Owned by City | - | C1-2 | 15 WEST ENGLEWOOD | Unverified | - | _ |
| 20-19-202-003-0000 | 1851 W 63RD ST | | - | RS-3 | 15 WEST ENGLEWOOD | Unverified | _ | _ |
| 20-07-304-043-0000 | 2326 W 52ND ST | Owned by City | _ | C1-2 | 15 GAGE PARK | Unverified | - | _ |
| 20-18-221-028-0000 | 5708 S PAULINA ST | Owned by City | _ | RS-3 | 15 WEST ENGLEWOOD | Partially Verified | _ | _ |
| | | | | | | | | |
| 20-19-217-029-0000 | 6522 S WOLCOTT AVE | Owned by City | - | RS-3 | 15 WEST ENGLEWOOD | Unverified | - | - |
| 20-18-423-009-0000 | 6123 S MARSHFIELD AVE | Owned by City | - | RS-3 | 15 WEST ENGLEWOOD | Unverified | - | - |
| 20-07-117-033-0000 | 4936 S SEELEY AVE | | - | RS-3 | 15 NEW CITY | Unverified | - | - |
| 20-18-420-004-0000 | 6109 S WOOD ST | Owned by City | - | RS-3 | 15 WEST ENGLEWOOD | Unverified | - | - |
| 20-19-203-032-0000 | 6336 S WOOD ST | Owned by City | - | RS-3 | 15 WEST ENGLEWOOD | Partially Verified | - | - |
| 20-18-106-037-0000 | 2013 W GARFIELD BLVD | Owned by City | - | B3-2 | 15 WEST ENGLEWOOD | Unverified | - | - |
| 20-18-407-013-0000 | 5937 S MARSHFIELD AVE | Owned by City | - | RS-3 | 15 WEST ENGLEWOOD | Partially Verified | - | _ |
| 20-19-231-001-0000 | 6601 S MARSHFIELD AVE | Owned by City | _ | RS-3 | 15 WEST ENGLEWOOD | Unverified | _ | _ |
| 20-18-208-019-0000 | | | | B1-1 | 15 WEST ENGLEWOOD | Unverified | | _ |
| | 5655 S DAMEN AVE | Owned by City | | | 15 WEST ENGLEWOOD 15 WEST ENGLEWOOD | Unverified | | - |
| 20-18-112-017-0000 | 5600 S DAMEN AVE | Owned by City | - | RS-3 | | | - | - |
| 20-19-229-032-0000 | 6634 S PAULINA ST | | - | RS-3 | 15 WEST ENGLEWOOD | Unverified | - | - |
| 20-18-411-013-0000 | | Owned by City | - | RS-3 | 15 WEST ENGLEWOOD | Unverified | - | - |
| 20-19-203-003-0000 | 6033 S HONORE ST | | - | RS-3 | 15 WEST ENGLEWOOD | Unverified | - | - |
| | 1817 W 63RD ST | Owned by City | | RS-3 | | Partially Verified | - | _ |
| 20-18-212-030-0000 | | Owned by City Owned by City | - | N3-3 | 15 WEST ENGLEWOOD | | | |
| 20-18-212-030-0000 20-19-215-023-0000 | 1817 W 63RD ST | | - | C1-2 | 15 WEST ENGLEWOOD 15 WEST ENGLEWOOD | Partially Verified | - | - |
| 20-19-215-023-0000 | 1817 W 63RD ST 5620 S HERMITAGE AVE 6402 S ASHLAND AVE | Owned by City Owned by City | - | C1-2 | 15 WEST ENGLEWOOD | | - | - |
| 20-19-215-023-0000 20-19-211-036-0000 | 1817 W 63RD ST 5620 S HERMITAGE AVE 6402 S ASHLAND AVE 6434 S WOOD ST | Owned by City Owned by City Owned by City | - | C1-2 RS-3 | 15 WEST ENGLEWOOD 15 WEST ENGLEWOOD | Unverified | - | - |
| 20-19-215-023-0000 20-19-211-036-0000 20-19-231-025-0000 | 1817 W 63RD ST 5620 S HERMITAGE AVE 6402 S ASHLAND AVE 6434 S WOOD ST 6610 S ASHLAND AVE | Owned by City Owned by City Owned by City Owned by City | - - - | C1-2 RS-3 C1-2 | 15 WEST ENGLEWOOD 15 WEST ENGLEWOOD 15 WEST ENGLEWOOD | Unverified Unverified | - - - | - |
| 20-19-215-023-0000 20-19-211-036-0000 20-19-231-025-0000 20-19-415-040-0000 | 1817 W 63RD ST 5620 S HERMITAGE AVE 6402 S ASHLAND AVE 6434 S WOOD ST 6610 S ASHLAND AVE 6444 S ASHLAND AVE | Owned by City Owned by City Owned by City Owned by City Owned by City | - - - | C1-2 RS-3 C1-2 C1-2 | 15 WEST ENGLEWOOD 15 WEST ENGLEWOOD 15 WEST ENGLEWOOD 15 WEST ENGLEWOOD | Unverified Unverified Partially Verified | - | |
| 20-19-215-023-0000 20-19-211-036-0000 20-19-231-025-0000 20-19-415-040-0000 20-18-217-034-0000 | 1817 W 63RD ST 5620 S HERMITAGE AVE 6402 S ASHLAND AVE 6434 S WOOD ST 6610 S ASHLAND AVE 6444 S ASHLAND AVE 5738 S WOLCOTT AVE | Owned by City Owned by City Owned by City Owned by City Owned by City Owned by City | - - - - | C1-2 RS-3 C1-2 C1-2 RS-3 | 15 WEST ENGLEWOOD | Unverified Unverified Partially Verified Unverified | - - - - | - |
| 20-19-215-023-0000 20-19-211-036-0000 20-19-231-025-0000 20-19-415-040-0000 20-18-217-034-0000 20-18-413-040-0000 | 1817 W 63RD ST 5620 S HERMITAGE AVE 6402 S ASHLAND AVE 6434 S WOOD ST 6610 S ASHLAND AVE 6444 S ASHLAND AVE 5738 S WOLCOTT AVE 1716 W 61ST ST | Owned by City | - - - - | C1-2 RS-3 C1-2 C1-2 RS-3 RS-3 | 15 WEST ENGLEWOOD | Unverified Unverified Partially Verified Unverified Unverified | | |
| 20-19-215-023-0000 20-19-211-036-0000 20-19-210-025-0000 20-19-415-040-0000 20-18-217-034-0000 20-18-413-040-0000 20-19-226-031-0000 | 1817 W 63RD ST 5620 S HERMITAGE AVE 6402 S ASHLAND AVE 6434 S WOOD ST 6610 S ASHLAND AVE 6444 S ASHLAND AVE 6444 S ASHLAND AVE 5738 S WOLCOTT AVE 1716 W 61ST ST 6640 S HONORE ST | Owned by City Owned by City | - - - - - | C1-2 RS-3 C1-2 C1-2 RS-3 RS-3 | 15 WEST ENGLEWOOD | Unverified Unverified Partially Verified Unverified Unverified Unverified | | |
| 20-19-215-023-0000 20-19-211-036-0000 20-19-231-025-0000 20-19-415-040-0000 20-18-217-034-0000 20-18-413-040-0000 20-18-419-008-0000 | 1817 W 63RD ST 5620 S HERMITAGE AVE 6402 S ASHLAND AVE 6434 S WOOD ST 6610 S ASHLAND AVE 6444 S ASHLAND AVE 5738 S WOLCOTT AVE 1716 W 61ST ST 6640 S HONORE ST 6119 S HONORE ST | Owned by City | - - - - - - | C1-2 RS-3 C1-2 C1-2 RS-3 RS-3 RS-3 RS-3 | 15 WEST ENGLEWOOD | Unverified Unverified Partially Verified Unverified Unverified Unverified Partially Verified | · · · · · · · · · · · · · · · · · · · | |
| 20-19-215-023-0000 20-19-211-036-0000 20-19-210-025-0000 20-19-415-040-0000 20-18-217-034-0000 20-18-413-040-0000 20-19-226-031-0000 | 1817 W 63RD ST 5620 S HERMITAGE AVE 6402 S ASHLAND AVE 6434 S WOOD ST 6610 S ASHLAND AVE 6444 S ASHLAND AVE 6444 S ASHLAND AVE 5738 S WOLCOTT AVE 1716 W 61ST ST 6640 S HONORE ST | Owned by City | - - - - - - - | C1-2 RS-3 C1-2 C1-2 RS-3 RS-3 | 15 WEST ENGLEWOOD | Unverified Unverified Partially Verified Unverified Unverified Unverified | | |
| 20-19-215-023-0000 20-19-211-036-0000 20-19-231-025-0000 20-19-415-040-0000 20-18-217-034-0000 20-18-413-040-0000 20-18-419-008-0000 | 1817 W 63RD ST 5620 S HERMITAGE AVE 6402 S ASHLAND AVE 6434 S WOOD ST 6610 S ASHLAND AVE 6444 S ASHLAND AVE 5738 S WOLCOTT AVE 1716 W 61ST ST 6640 S HONORE ST 6119 S HONORE ST | Owned by City | - - - | C1-2 RS-3 C1-2 C1-2 RS-3 RS-3 RS-3 RS-3 | 15 WEST ENGLEWOOD | Unverified Unverified Partially Verified Unverified Unverified Unverified Partially Verified | | |
| 20-19-215-023-0000 20-19-211-036-0000 20-19-231-025-0000 20-19-415-040-0000 20-18-217-034-0000 20-18-413-040-0000 20-19-226-031-0000 20-19-203-006-0000 | 1817 W 63RD ST 5620 S HERMITAGE AVE 6402 S ASHLAND AVE 6434 S WOOD ST 6610 S ASHLAND AVE 6444 S ASHLAND AVE 5738 S WOLCOTT AVE 1716 W 61ST ST 6640 S HONORE ST 6119 S HONORE ST 1809 W 63RD ST | Owned by City Owned by City | - - - | C1-2 RS-3 C1-2 C1-2 RS-3 RS-3 RS-3 RS-3 RS-3 | 15 WEST ENGLEWOOD | Unverified Unverified Partially Verified Unverified Unverified Unverified Partially Verified Unverified | | |
| 20-19-215-023-0000 20-19-211-035-0000 20-19-211-025-0000 20-19-415-040-0000 20-18-217-034-0000 20-18-213-040-0000 20-19-226-031-0000 20-19-203-006-0000 20-19-203-006-0000 20-19-204-030-0000 | 1817 W 63RD ST 5620 S HERMITAGE AVE 6402 S ASHLAND AVE 6434 S WOOD ST 6610 S ASHLAND AVE 6444 S ASHLAND AVE 6444 S ASHLAND AVE 5738 S WOLCOTT AVE 1716 W 61ST ST 6640 S HONORE ST 6119 S HONORE ST 6199 S HONORE ST 6330 S HERMITAGE AVE | Owned by City | - - - | C1-2 RS-3 C1-2 C1-2 RS-3 RS-3 RS-3 RS-3 RS-3 RS-3 | 15 WEST ENGLEWOOD | Unverified Unverified Partially Verified Unverified Unverified Partially Verified Unverified Unverified Unverified Unverified | | |
| 20-19-215-023-0000 20-19-211-035-0000 20-19-231-025-0000 20-19-415-040-0000 20-18-217-034-0000 20-18-413-040-0000 20-18-419-008-0000 20-19-203-006-0000 20-19-203-006-0000 20-19-204-0000 | 1817 W 63RD ST 5620 S HERMITAGE AVE 6402 S ASHLAND AVE 6434 S WOOD ST 6610 S ASHLAND AVE 6434 S ASHLAND AVE 6444 S ASHLAND AVE 5738 S WOLCOTT AVE 1716 W 61ST ST 6640 S HONORE ST 1809 W 63RD ST 6330 S HERMITAGE AVE 1947 W 63RD ST | Owned by City | - - - | C1-2 RS-3 C1-2 C1-2 RS-3 RS-3 RS-3 RS-3 RS-3 RS-3 RS-3 | 15 WEST ENGLEWOOD | Unverified Unverified Partially Verified Unverified | | |

| 20-18-413-036-0000 | 6042 S PAULINA ST | Owned by City | - | RS-3 | 15 WEST ENGLEWOOD | Unverified | - | - |
|--------------------------------------------------------------------------------------------------------------------------------------------------------------------------------------------------------------------------------------------------------------------------------------------------------------------------------------------------------------------------------------------------------------------------------------------------------------------------------------------------|-------------------------------------------------------------------------------------------------------------------------------------------------------------------------------------------------------------------------------------------------------------------------------------------------------------------------------------------------------------------------------------------------------------------------------------------------------------------------------------------------------------------------------------------------------------------------------------------------------------------------------|---------------------------------------------------------------------------------------------------------------------------------------------------------------------------------------------------------------------------------------------------------------------------------------------------------------------------------------------------------------------------------------------------------------------------------------------------------------------------------------------------------------------------------------------------------------------------------------------------------------------------------------------------------------------|--------------------------------------|--------------------------------------------------------------|-------------------------------------------------------------------------------------------------------------------------------------------------------------------------------------------------------------------------------------------------------------------------------------------------------------------------------------------------------------------------------------------------------------------------------------------------------------------------------------------------------------------------------------------------------------------------------------------------------------------------------------------------------------------------------------------|----------------------------------------------------------------------------------------------------------------------------------------------------------------------------------------------------------------------------------------------------------------------------------------------------------------------------------------------------------------------------------------------------------------------------------------------------------------------|-----------------------|---|
| 20-18-403-037-0000 | 5938 S WOOD ST | Owned by City | - | RS-3 | 15 WEST ENGLEWOOD | Unverified | - | - |
| 20-18-427-025-0000 | 6216 S WOOD ST | Owned by City | - | RS-3 | 15 WEST ENGLEWOOD | Unverified | - | - |
| 20-18-426-046-0000 | 6216 S HONORE ST | Owned by City | - | RS-3 | 15 WEST ENGLEWOOD | Unverified | - | _ |
| 20-18-419-038-0000 | 6138 S WOOD ST | Owned by City | | RS-3 | 15 WEST ENGLEWOOD | Unverified | _ | _ |
| 20-18-403-023-0000 | 5958 S HONORE ST | | _ | RS-3 | 15 WEST ENGLEWOOD | | | |
| | | Owned by City | - | | | Partially Verified | - | - |
| 20-19-203-030-0000 | 6332 S WOOD ST | Owned by City | - | RS-3 | 15 WEST ENGLEWOOD | Unverified | - | - |
| 20-18-404-017-0000 | 5915 S WOOD ST | Owned by City | - | RS-3 | 15 WEST ENGLEWOOD | Partially Verified | - | - |
| 20-18-404-025-0000 | 5957 S WOOD ST | Owned by City | - | RS-3 | 15 WEST ENGLEWOOD | Partially Verified | - | - |
| 20-18-427-024-0000 | 6214 S WOOD ST | Owned by City | - | RS-3 | 15 WEST ENGLEWOOD | Unverified | - | - |
| 20-19-206-048-0000 | 6321 S PAULINA ST | Owned by City | - | RS-3 | 15 WEST ENGLEWOOD | Partially Verified | - | - |
| 20-18-410-012-0000 | 6029 S WOLCOTT AVE | Owned by City | - | RS-3 | 15 WEST ENGLEWOOD | Unverified | - | - |
| 20-18-409-031-0000 | 6016 S WOLCOTT AVE | Owned by City | - | RS-3 | 15 WEST ENGLEWOOD | Unverified | - | _ |
| 20-19-202-006-0000 | 1843 W 63RD ST | Owned by City | _ | RS-3 | 15 WEST ENGLEWOOD | Unverified | _ | _ |
| 20-18-225-036-0000 | 1900 W 59TH ST | Owned by City | _ | M1-1 | 15 WEST ENGLEWOOD | Partially Verified | _ | _ |
| | | | | | | | | |
| 20-18-404-027-0000 | 5955 S WOOD ST | Owned by City | - | RS-3 | 15 WEST ENGLEWOOD | Unverified | - | - |
| 20-19-225-005-0000 | 6611 S WINCHESTER AVE | Owned by City | - | RS-3 | 15 WEST ENGLEWOOD | Partially Verified | - | - |
| 20-18-428-023-0000 | 6222 S HERMITAGE AVE | Owned by City | - | RS-3 | 15 WEST ENGLEWOOD | Unverified | - | - |
| 20-18-405-007-0000 | 1709 W 59TH ST | Owned by City | - | RS-3 | 15 WEST ENGLEWOOD | Partially Verified | - | - |
| 20-19-215-018-0000 | 6443 S MARSHFIELD AVE | Owned by City | - | RS-3 | 15 WEST ENGLEWOOD | Unverified | - | - |
| 20-18-111-039-0000 | 5658 S SEELEY AVE | Owned by City | - | RS-3 | 15 WEST ENGLEWOOD | Unverified | - | - |
| 20-19-223-044-0000 | 6550 S ASHLAND AVE | Owned by City | - | C1-2 | 15 WEST ENGLEWOOD | Unverified | - | - |
| 20-19-212-014-0000 | 6441 S WOOD ST | Owned by City | | RS-3 | 15 WEST ENGLEWOOD | Unverified | _ | _ |
| 20-18-112-022-0000 | 5612 S DAMEN AVE | Owned by City | _ | RS-3 | 15 WEST ENGLEWOOD | Unverified | _ | _ |
| | | | | | | | | |
| 20-19-203-029-0000 | 6328 S WOOD ST | Owned by City | - | RS-3 | 15 WEST ENGLEWOOD | Unverified | - | - |
| 20-18-403-036-0000 | 5936 S WOOD ST | Owned by City | - | RS-3 | 15 WEST ENGLEWOOD | Unverified | - | - |
| 20-18-427-023-0000 | 6212 S WOOD ST | Owned by City | - | RS-3 | 15 WEST ENGLEWOOD | Unverified | - | - |
| 20-18-420-047-0000 | 6156 S HERMITAGE AVE | Owned by City | - | RS-3 | 15 WEST ENGLEWOOD | Unverified | - | - |
| 20-19-203-023-0000 | 6314 S WOOD ST | Owned by City | - | RS-3 | 15 WEST ENGLEWOOD | Unverified | - | - |
| 20-18-413-039-0000 | 1718 W 61ST ST | Owned by City | - | RS-3 | 15 WEST ENGLEWOOD | Partially Verified | - | _ |
| 20-19-200-011-0000 | 6327 S DAMEN AVE | Owned by City | | RS-3 | 15 WEST ENGLEWOOD | Unverified | _ | _ |
| 20-19-225-007-0000 | 6617 S WINCHESTER AVE | Owned by City | _ | RS-3 | 15 WEST ENGLEWOOD | Partially Verified | _ | |
| | | | - | | | | - | - |
| 20-18-227-002-0000 | 1823 W 58TH ST | Owned by City | - | RS-3 | 15 WEST ENGLEWOOD | Unverified | - | - |
| 20-18-422-016-0000 | 6141 S PAULINA ST | Owned by City | - | RS-3 | 15 WEST ENGLEWOOD | Unverified | - | - |
| 20-19-206-013-0000 | 6325 S PAULINA ST | Owned by City | - | RS-3 | 15 WEST ENGLEWOOD | Unverified | - | - |
| 20-18-116-022-0000 | 5714 S HOYNE AVE | Owned by City | - | RS-3 | 15 WEST ENGLEWOOD | Unverified | - | - |
| 20-19-206-026-0000 | 6359 S PAULINA ST | Owned by City | - | RS-3 | 15 WEST ENGLEWOOD | Partially Verified | - | _ |
| 20-19-229-029-0000 | 6624 S PAULINA ST | Owned by City | | RS-3 | 15 WEST ENGLEWOOD | Unverified | _ | _ |
| 20-18-229-003-0000 | 5809 S HERMITAGE AVE | | _ | RS-3 | 15 WEST ENGLEWOOD | Unverified | | |
| | | Owned by City | - | | | | - | - |
| 20-18-200-010-0000 | 5525 S DAMEN AVE | Owned by City | - | B1-1 | 15 WEST ENGLEWOOD | Unverified | - | - |
| 20-18-404-011-0000 | 5729 S WOOD ST | Owned by City | - | RM-5 | 15 WEST ENGLEWOOD | Partially Verified | - | - |
| 20-18-221-026-0000 | 5702 S PAULINA ST | Owned by City | - | RS-3 | 15 WEST ENGLEWOOD | Unverified | - | - |
| 20-18-425-026-0000 | 6222 S WOLCOTT AVE | Owned by City | - | RS-3 | 15 WEST ENGLEWOOD | Unverified | = | - |
| 20-18-428-032-0000 | 1754 W 63RD ST | Owned by City | - | RS-3 | 15 WEST ENGLEWOOD | Partially Verified | - | _ |
| 20-18-426-016-0000 | 6241 S WOLCOTT AVE | Owned by City | | RS-3 | 15 WEST ENGLEWOOD | Partially Verified | _ | _ |
| 20-18-422-020-0000 | 6151 S PAULINA ST | Owned by City | _ | RS-3 | 15 WEST ENGLEWOOD | Unverified | _ | _ |
| | | Owned by City | _ | RS-3 | 15 WEST ENGLEWOOD | Unverified | | |
| 20-18-111-013-0000 20-18-404-013-0000 | 5637 S HOYNE AVE 5921 S WOOD ST | | - | RS-3 | 15 WEST ENGLEWOOD | Unverified | - | - |
| 20-19-206-033-0000 | | Owned by City | - | RS-3 | | Unverified | - | - |
| | 6330 S MARSHFIELD AVE | Owned by City | - | | 15 WEST ENGLEWOOD | | - | - |
| 20-18-429-039-0000 | 1710 W 63RD ST | Owned by City | - | RS-3 | 15 WEST ENGLEWOOD | Unverified | - | - |
| 20-19-212-027-0000 | 6420 S HERMITAGE AVE | Owned by City | - | RS-3 | 15 WEST ENGLEWOOD | Partially Verified | - | - |
| 20-18-425-025-0000 | 6220 S WOLCOTT AVE | Owned by City | - | RS-3 | 15 WEST ENGLEWOOD | Partially Verified | - | - |
| 20-19-203-031-0000 | 6334 S WOOD ST | Owned by City | - | RS-3 | 15 WEST ENGLEWOOD | Unverified | - | - |
| 20-18-427-011-0000 | 6229 S HONORE ST | Owned by City | - | RS-3 | 15 WEST ENGLEWOOD | Unverified | - | - |
| 20-18-412-019-0000 | 6000 S HERMITAGE AVE | Owned by City | - | RS-3 | 15 WEST ENGLEWOOD | Unverified | - | - |
| 20-19-229-030-0000 | 6628 S PAULINA ST | Owned by City | - | RS-3 | 15 WEST ENGLEWOOD | Unverified | - | _ |
| 20-18-403-034-0000 | 5932 S WOOD ST | Owned by City | _ | RS-3 | 15 WEST ENGLEWOOD | Unverified | = | _ |
| 20-18-117-033-0000 | 5744 S SEELEY AVE | Owned by City | | RS-3 | 15 WEST ENGLEWOOD | Unverified | _ | _ |
| 20-18-425-032-0000 | 6242 S WOLCOTT AVE | | _ | RS-3 | 15 WEST ENGLEWOOD | Unverified | | |
| | | Owned by City | | | | | - | - |
| 20-19-203-028-0000 | 6326 S WOOD ST | Owned by City | - | RS-3 | 15 WEST ENGLEWOOD | Unverified | - | - |
| 20-18-427-008-0000 | 6221 S HONORE ST | Owned by City | - | RS-3 | 15 WEST ENGLEWOOD | Unverified | - | - |
| 20-19-205-011-0000 | 6321 S HERMITAGE AVE | Owned by City | - | RS-3 | 15 WEST ENGLEWOOD | Partially Verified | - | - |
| 20-19-215-034-0000 | 6448 S ASHLAND AVE | Owned by City | - | C1-2 | 15 WEST ENGLEWOOD | Unverified | - | - |
| 20-19-231-026-0000 | 6632 S ASHLAND AVE | Owned by City | - | C1-2 | 15 WEST ENGLEWOOD | Unverified | - | - |
| 20-19-212-011-0000 | 6431 S WOOD ST | Owned by City | - | RS-3 | 15 WEST ENGLEWOOD | Unverified | - | _ |
| 20-18-429-005-0000 | 6211 S HERMITAGE AVE | Owned by City | | RS-3 | 15 WEST ENGLEWOOD | Unverified | _ | _ |
| | 6001 S WOLCOTT AVE | | | | | | | |
| 20-18-410-001-0000 | | Owned by City | - | RS-3 | 15 WEST ENGLEWOOD | Partially Verified | - | - |
| 20-19-215-011-0000 | 6427 S MARSHFIELD AVE | Owned by City | - | RS-3 | 15 WEST ENGLEWOOD | Unverified | = | - |
| 20-19-200-007-0000 | 6315 S DAMEN AVE | Owned by City | - | RS-3 | 15 WEST ENGLEWOOD | Unverified | - | - |
| 20-19-230-026-0000 | 6620 S MARSHFIELD AVE | Owned by City | - | RS-3 | 15 WEST ENGLEWOOD | Unverified | - | - |
| 20-19-222-016-0000 | 6545 S PAULINA ST | Owned by City | - | RS-3 | 15 WEST ENGLEWOOD | Unverified | - | - |
| 20-18-426-023-0000 | 6214 S HONORE ST | Owned by City | - | RS-3 | 15 WEST ENGLEWOOD | Partially Verified | - | - |
| 20-18-412-023-0000 | 6010 S HERMITAGE AVE | Owned by City | - | RS-3 | 15 WEST ENGLEWOOD | Unverified | - | _ |
| 20-18-422-021-0000 | 6153 S PAULINA ST | Owned by City | | RS-3 | 15 WEST ENGLEWOOD | Unverified | - | _ |
| 20-18-430-027-0000 | 6240 S MARSHFIELD AVE | Owned by City | _ | RS-3 | 15 WEST ENGLEWOOD | Unverified | - | _ |
| | | | _ | | | Unverified | _ | |
| 20-18-411-010-0000 | | Owned his City | - | | | onvermen | - | - |
| | 6025 S HONORE ST | Owned by City | | RS-3 | 15 WEST ENGLEWOOD | | - | - |
| 20-19-203-001-0000 | 6025 S HONORE ST 1821 W 63RD ST | Owned by City | - | RS-3 | 15 WEST ENGLEWOOD | Unverified | | |
| 20-19-203-001-0000 20-18-112-018-0000 | 6025 S HONORE ST | | - | | | | - | - |
| | 6025 S HONORE ST 1821 W 63RD ST | Owned by City | = = = | RS-3 | 15 WEST ENGLEWOOD | Unverified | - | - |
| 20-18-112-018-0000 | 6025 S HONORE ST 1821 W 63RD ST 5602 S DAMEN AVE | Owned by City Owned by City | - | RS-3 RS-3 | 15 WEST ENGLEWOOD 15 WEST ENGLEWOOD | Unverified Unverified | - | - |
| 20-18-112-018-0000 20-18-410-016-0000 | 6025 S HONORE ST 1821 W 63RD ST 5602 S DAMEN AVE 6043 S WOLCOTT AVE 5944 S MARSHFIELD AVE | Owned by City Owned by City Owned by City Owned by City | - | RS-3 RS-3 RS-3 | 15 WEST ENGLEWOOD 15 WEST ENGLEWOOD 15 WEST ENGLEWOOD 15 WEST ENGLEWOOD | Unverified Unverified Partially Verified | - - - | - |
| 20-18-112-018-0000 20-18-410-016-0000 20-18-406-041-0000 20-18-429-009-0000 | 6025 S HONORE ST 1821 W 63RD ST 5602 S DAMEN AVE 6043 S WOLCOTT AVE 5944 S MARSHFIELD AVE 6223 S HERMITAGE AVE | Owned by City Owned by City Owned by City Owned by City Owned by City | - | RS-3 RS-3 RS-3 RS-3 | 15 WEST ENGLEWOOD 15 WEST ENGLEWOOD 15 WEST ENGLEWOOD 15 WEST ENGLEWOOD 15 WEST ENGLEWOOD | Unverified Unverified Partially Verified Partially Verified Partially Verified | - - - | - |
| 20-18-112-018-0000 20-18-410-016-0000 20-18-406-041-0000 20-18-429-009-0000 20-18-425-031-0000 | 6025 S HONORE ST 1821 W 63RD ST 5602 S DAMEN AVE 6043 S WOLCOTT AVE 5944 S MARSHFIELD AVE 6223 S HERMITAGE AVE 6224 S WOLCOTT AVE | Owned by City Owned by City Owned by City Owned by City Owned by City Owned by City | - | RS-3 RS-3 RS-3 RS-3 RS-3 | 15 WEST ENGLEWOOD | Unverified Unverified Partially Verified Partially Verified Partially Verified Unverified | - - - - | - |
| 20-18-112-018-0000 20-18-410-016-0000 20-18-406-041-0000 20-18-429-009-0000 20-18-425-031-0000 20-19-204-016-0000 | 6025 S HONORE ST 1821 W 63RD ST 5602 S DAMEN AVE 6043 S WOLCOTT AVE 5944 S MARSHFIELD AVE 6223 S HERMITAGE AVE 6224 S WOLCOTT AVE 6339 S WOOD ST | Owned by City | - | RS-3 RS-3 RS-3 RS-3 RS-3 RS-3 | 15 WEST ENGLEWOOD | Unverified Unverified Partially Verified Partially Verified Partially Verified Unverified Unverified | | |
| 20-18-112-018-0000 20-18-410-016-0000 20-18-406-041-0000 20-18-429-009-0000 20-18-425-031-0000 20-19-204-016-0000 20-19-212-013-0000 | 6025 S HONORE ST 1821 W 63RD ST 5602 S DAMEN AVE 6043 S WOLCOTT AVE 5944 S MARSHFIELD AVE 6223 S HERMITAGE AVE 6234 S WOLCOTT AVE 6339 S WOOD ST 6439 S WOOD ST | Owned by City | - - - - - | RS-3 RS-3 RS-3 RS-3 RS-3 RS-3 RS-3 | 15 WEST ENGLEWOOD | Unverified Unverified Partially Verified Partially Verified Partially Verified Unverified Unverified Unverified Unverified | - - - - - | - |
| 20-18-112-018-0000 20-18-410-016-0000 20-18-406-041-0000 20-18-429-009-0000 20-18-425-031-0000 20-19-204-016-0000 20-19-212-013-0000 20-18-427-022-0000 | 6025 S HONORE ST 1821 W 63RD ST 5602 S DAMEN AVE 6043 S WOLCOTT AVE 5944 S MARSHFIELD AVE 6223 S HERNITAGE AVE 6234 S WOLCOTT AVE 6339 S WOOD ST 6439 S WOOD ST 6208 S WOOD ST | Owned by City Owned by City | - | RS-3 RS-3 RS-3 RS-3 RS-3 RS-3 RS-3 RS-3 | 15 WEST ENGLEWOOD | Unverified Unverified Partially Verified Partially Verified Partially Verified Unverified Unverified Unverified Unverified Partially Verified | | - |
| 20-18-112-018-0000 20-18-410-016-0000 20-18-406-041-0000 20-18-429-009-0000 20-18-429-009-0000 20-19-204-016-0000 20-19-212-013-0000 20-18-427-022-0000 20-18-412-024-0000 | 6025 S HONORE ST 1821 W 63RD ST 5602 S DAMEN AVE 6043 S WOLCOTT AVE 5944 S MARSHFIELD AVE 6223 S HERMITAGE AVE 6234 S WOLCOTT AVE 6339 S WOOD ST 6439 S WOOD ST 6208 S WOOD ST 6014 S HERMITAGE AVE | Owned by City Owned by City | - - - - - | RS-3 RS-3 RS-3 RS-3 RS-3 RS-3 RS-3 RS-3 | 15 WEST ENGLEWOOD | Unverified Unverified Partially Verified Partially Verified Partially Verified Unverified Unverified Unverified Partially Verified Unverified Unverified Unverified | - - - - - | - |
| 20-18-112-018-0000 20-18-410-016-0000 20-18-406-041-0000 20-18-429-009-0000 20-18-425-031-0000 20-19-204-016-0000 20-19-212-013-0000 20-18-427-022-0000 | 6025 S HONORE ST 1821 W 63RD ST 5602 S DAMEN AVE 6043 S WOLCOTT AVE 5944 S MARSHFIELD AVE 6223 S HERNITAGE AVE 6234 S WOLCOTT AVE 6339 S WOOD ST 6439 S WOOD ST 6208 S WOOD ST | Owned by City Owned by City | - - - - - | RS-3 RS-3 RS-3 RS-3 RS-3 RS-3 RS-3 RS-3 | 15 WEST ENGLEWOOD | Unverified Unverified Partially Verified Partially Verified Partially Verified Unverified Unverified Unverified Unverified Partially Verified | - - - - - | - |
| 20-18-112-018-0000 20-18-410-016-0000 20-18-406-041-0000 20-18-429-009-0000 20-18-429-009-0000 20-19-204-016-0000 20-19-212-013-0000 20-18-427-022-0000 20-18-412-024-0000 | 6025 S HONORE ST 1821 W 63RD ST 5602 S DAMEN AVE 6043 S WOLCOTT AVE 5944 S MARSHFIELD AVE 6223 S HERMITAGE AVE 6234 S WOLCOTT AVE 6339 S WOOD ST 6439 S WOOD ST 6208 S WOOD ST 6014 S HERMITAGE AVE | Owned by City Owned by City | - - - - - | RS-3 RS-3 RS-3 RS-3 RS-3 RS-3 RS-3 RS-3 | 15 WEST ENGLEWOOD | Unverified Unverified Partially Verified Partially Verified Partially Verified Unverified Unverified Unverified Partially Verified Unverified Unverified Unverified | - - - - - | - |
| 20-18-112-018-0000 20-18-410-016-0000 20-18-406-041-0000 20-18-429-009-0000 20-18-425-031-0000 20-19-204-016-0000 20-19-212-013-0000 20-18-427-022-0000 20-18-412-024-0000 20-18-411-016-0000 | 6025 S HONORE ST 1821 W 63RD ST 5602 S DAMEN AVE 6043 S WOLCOTT AVE 5944 S MARSHFIELD AVE 6223 S HERMITAGE AVE 6234 S WOLCOTT AVE 6339 S WOOD ST 6208 S WOOD ST 6208 S WOOD ST 6014 S HERMITAGE AVE 6014 S HONORE ST | Owned by City Owned by City | - - - - - | RS-3 RS-3 RS-3 RS-3 RS-3 RS-3 RS-3 RS-3 | 15 WEST ENGLEWOOD | Unverified Unverified Partially Verified Partially Verified Unverified Unverified Unverified Unverified Unverified Partially Verified Partially Verified Partially Verified | - - - - - | - |
| 20-18-112-018-0000 20-18-410-016-0000 20-18-406-041-0000 20-18-429-009-0000 20-18-429-009-0000 20-19-204-016-0000 20-19-212-013-0000 20-18-412-024-0000 20-18-411-016-0000 20-18-412-022-0000 20-18-412-022-0000 20-19-225-010-0000 | 6025 S HONORE ST 1821 W 63RD ST 5602 S DAMEN AVE 6043 S WOLCOTT AVE 5944 S MARSHFIELD AVE 6223 S HERMITAGE AVE 6224 S WOLCOTT AVE 6339 S WOOD ST 6439 S WOOD ST 6014 S HERMITAGE AVE 6041 S HONORE ST 6003 S WOOD ST 6603 S WINORE ST | Owned by City | - - - - - - - - | RS-3 RS-3 RS-3 RS-3 RS-3 RS-3 RS-3 RS-3 | 15 WEST ENGLEWOOD | Unverified Unverified Partially Verified Partially Verified Partially Verified Unverified Unverified Unverified Unverified Unverified Partially Verified Partially Verified Unverified Partially Verified Unverified | - - - - - | - |
| 20-18-112-018-0000 20-18-410-016-0000 20-18-406-041-0000 20-18-429-009-0000 20-18-425-031-0000 20-19-210-016-0000 20-19-212-013-0000 20-18-427-022-0000 20-18-411-016-0000 20-18-411-016-0000 20-18-412-002-0000 20-18-412-002-00000 20-18-420-040-0000 | 6025 S HONORE ST 1821 W 63RD ST 5602 S DAMEN AVE 6043 S WOLCOTT AVE 5944 S MARSHFIELD AVE 6223 S HERMITAGE AVE 6234 S WOLCOTT AVE 6339 S WOOD ST 6208 S WOOD ST 6208 S WOOD ST 6014 S HERMITAGE AVE 6041 S HONORE ST 6003 S WOOD ST | Owned by City | - - - - - - - - | RS-3 RS-3 RS-3 RS-3 RS-3 RS-3 RS-3 RS-3 | 15 WEST ENGLEWOOD | Unverified Unverified Partially Verified Partially Verified Partially Verified Unverified Unverified Unverified Unverified Partially Verified Partially Verified Partially Verified Unverified Unverified Unverified Unverified Unverified Unverified | - - - - - | - |
| 20-18-112-018-0000 20-18-410-016-0000 20-18-420-041-0000 20-18-425-031-0000 20-18-425-031-0000 20-19-212-013-0000 20-18-427-022-0000 20-18-412-024-0000 20-18-412-011-016-0000 20-18-412-002-0000 20-18-412-002-0000 20-18-212-018-0000 20-18-212-018-0000 20-18-212-018-0000 | 6025 S HONORE ST 1821 W 63RD ST 5602 S DAMEN AVE 6043 S WOLCOTT AVE 5944 S MARSHFIELD AVE 6223 S HERNITAGE AVE 6234 S WOLCOTT AVE 6399 S WOOD ST 6208 S WOOD ST 6208 S WOOD ST 6014 S HERNITAGE AVE 6031 S HORORE ST 6003 S WOOD ST 6625 S WINCHESTER AVE 6156 S HERNITAGE AVE 5604 S HERNITAGE AVE | Owned by City | - - - - - - - - | RS-3 RS-3 RS-3 RS-3 RS-3 RS-3 RS-3 RS-3 | 15 WEST ENGLEWOOD | Unverified Unverified Partially Verified Partially Verified Partially Verified Unverified | - - - - - | - |
| 20-18-112-018-0000 20-18-410-016-0000 20-18-406-041-0000 20-18-429-009-0000 20-18-429-009-0000 20-19-204-016-0000 20-19-212-013-0000 20-18-427-022-0000 20-18-411-016-0000 20-18-412-022-0000 20-18-412-022-0000 20-18-420-0000 20-18-420-0000 20-18-420-0000 20-18-420-048-0000 20-18-421-024-0000 20-18-421-07-0000 | 6025 S HONORE ST 1821 W 63RD ST 5602 S DAMEN AVE 6043 S WOLCOTT AVE 5944 S MARSHFIELD AVE 6223 S HERMITAGE AVE 6234 S WOLCOTT AVE 6339 S WOOD ST 6439 S WOOD ST 6014 S HERMITAGE AVE 6041 S HONORE ST 6003 S WOOD ST 6625 S WINCHESTER AVE 6156 S HERMITAGE AVE 6045 S HERMITAGE AVE 6045 S HERMITAGE AVE 6045 S HERMITAGE AVE | Owned by City | | RS-3 RS-3 RS-3 RS-3 RS-3 RS-3 RS-3 RS-3 | 15 WEST ENGLEWOOD | Unverified Unverified Partially Verified Partially Verified Partially Verified Unverified | - - - - - | - |
| 20-18-112-018-0000 20-18-410-016-0000 20-18-420-041-0000 20-18-425-031-0000 20-18-425-031-0000 20-19-204-016-0000 20-19-212-013-0000 20-18-427-022-0000 20-18-411-016-0000 20-18-412-002-0000 20-18-412-002-0000 20-18-412-002-0000 20-18-212-024-0000 20-18-212-024-0000 20-18-212-024-0000 20-18-212-024-0000 20-18-212-024-0000 20-18-212-024-0000 | 6025 S HONORE ST 1821 W 63RD ST 5602 S DAMEN AVE 6043 S WOLCOTT AVE 5944 S MARSHFIELD AVE 6223 S HERMITAGE AVE 6223 S HERMITAGE AVE 6239 S WOOD ST 6208 S WOOD ST 6208 S WOOD ST 6014 S HERMITAGE AVE 6041 S HONORE ST 6003 S WOOD ST 625 S WINCHESTER AVE 6156 S HERMITAGE AVE 5645 S HERMITAGE AVE 5645 S HERMITAGE AVE 5645 S HERMITAGE AVE 5645 S HONORE ST 1712 W 63RD ST | Owned by City | - - - - - - - - | RS-3 RS-3 RS-3 RS-3 RS-3 RS-3 RS-3 RS-3 | 15 WEST ENGLEWOOD | Unverified Unverified Partially Verified Partially Verified Partially Verified Unverified Unverified Unverified Unverified Partially Verified Partially Verified Partially Verified Unverified Unverified Unverified Unverified Unverified Unverified Unverified Unverified Unverified | | - |
| 20-18-112-018-0000 20-18-410-016-0000 20-18-420-041-0000 20-18-425-031-0000 20-18-425-031-0000 20-19-212-013-0000 20-18-427-022-0000 20-18-412-024-0000 20-18-412-012-0000 20-18-412-012-0000 20-18-412-012-0000 20-18-412-012-0000 20-18-412-012-0000 20-18-412-012-0000 20-18-412-012-0000 20-18-412-012-0000 20-18-412-012-0000 20-18-412-012-0000 20-18-412-012-0000 20-18-412-012-0000 20-18-412-012-0000 20-18-412-012-0000 20-18-412-012-0000 | 6025 S HONORE ST 1821 W 63RD ST 5602 S DAMEN AVE 6043 S WOLCOTT AVE 5944 S MARSHFIELD AVE 6223 S HERNITAGE AVE 6234 S WOLCOTT AVE 6399 S WOOD ST 6208 S WOOD ST 6208 S WOOD ST 6014 S HERNITAGE AVE 6031 S HORORE ST 6003 S WOOD ST 6625 S WINCHESTER AVE 6156 S HERNITAGE AVE 5604 S HERNITAGE AVE 5604 S HERNITAGE AVE 5156 S HERNITAGE AVE 51712 W 63RD ST 61712 W 63RD ST 6037 S HERNITAGE AVE | Owned by City | | RS-3 RS-3 RS-3 RS-3 RS-3 RS-3 RS-3 RS-3 | 15 WEST ENGLEWOOD | Unverified Unverified Partially Verified Partially Verified Partially Verified Unverified | - - - - - | - |
| 20-18-112-018-0000 20-18-410-016-0000 20-18-406-041-0000 20-18-426-041-0000 20-18-429-009-0000 20-18-429-031-0000 20-19-212-013-0000 20-19-212-013-0000 20-18-412-022-0000 20-18-412-022-0000 20-18-412-022-0000 20-18-412-024-0000 20-18-429-048-0000 20-18-429-048-0000 20-18-429-038-0000 20-18-429-038-0000 20-18-431-016-0000 20-18-439-016-0000 | 6025 S HONORE ST 1821 W 63RD ST 5602 S DAMEN AVE 6043 S WOLCOTT AVE 5944 S MARSHFIELD AVE 6223 S HERMITAGE AVE 6234 S WOOD ST 6439 S WOOD ST 6208 S WOOD ST 6014 S HERMITAGE AVE 6041 S HONORE ST 6003 S WOOD ST 6025 S WINCHESTER AVE 6156 S HERMITAGE AVE 6045 HERMITAGE AVE 6045 HERMITAGE AVE 6045 HERMITAGE AVE 6037 S HERMITAGE AVE 6037 S HERMITAGE AVE | Owned by City | | RS-3 RS-3 RS-3 RS-3 RS-3 RS-3 RS-3 RS-3 | 15 WEST ENGLEWOOD | Unverified Unverified Partially Verified Partially Verified Partially Verified Unverified Partially Verified Partially Verified | | - |
| 20-18-112-018-0000 20-18-410-016-0000 20-18-420-041-0000 20-18-425-031-0000 20-18-425-031-0000 20-19-204-016-0000 20-19-212-013-0000 20-18-427-022-0000 20-18-417-024-0000 20-18-411-016-0000 20-18-412-002-0000 20-18-212-024-0000 20-18-212-024-0000 20-18-212-024-0000 20-18-213-016-0000 20-18-213-016-0000 20-18-413-016-0000 20-18-413-016-0000 20-18-413-016-0000 20-18-413-016-0000 20-18-413-016-0000 | 6025 S HONORE ST 1821 W 63RD ST 5602 S DAMEN AVE 6043 S WOLCOTT AVE 5944 S MARSHFIELD AVE 6223 S HERNITIAGE AVE 6234 S WOLCOTT AVE 6339 S WOOD ST 6208 S WOOD ST 6208 S WOOD ST 6004 S HERNITIAGE AVE 6004 S HONORE ST 6003 S WOOD ST 6155 S HERNITIAGE AVE 6156 S HERNITIAGE AVE 6165 S HERNITIAGE AVE 60023 S WINCHESTER AVE 6033 S WINCHESTER AVE 6033 S WINCHESTER AVE 6033 S WINCHESTER AVE 6032 S WINCHESTER AVE | Owned by City | | RS-3 RS-3 RS-3 RS-3 RS-3 RS-3 RS-3 RS-3 | 15 WEST ENGLEWOOD | Unverified Unverified Partially Verified Partially Verified Partially Verified Unverified Unverified Unverified Unverified Unverified Partially Verified Partially Verified Unverified | | - |
| 20-18-112-018-0000 20-18-410-016-0000 20-18-420-041-0000 20-18-425-031-0000 20-18-425-031-0000 20-19-212-013-0000 20-19-212-013-0000 20-18-412-024-0000 20-18-412-024-0000 20-18-412-012-0000 20-18-412-002-0000 20-18-225-010-0000 20-18-225-010-0000 20-18-212-024-0000 20-18-212-024-0000 20-18-412-002-0000 20-18-412-002-0000 20-18-413-016-0000 20-18-409-010-0000 20-18-409-010-0000 20-19-212-037-0000 | 6025 S HONORE ST 1821 W 63RD ST 5602 S DAMEN AVE 6043 S WOLCOTT AVE 5944 S MARSHFIELD AVE 6223 S HERNITAGE AVE 6234 S WOLCOTT AVE 6399 S WOOD ST 6208 S WOOD ST 6208 S WOOD ST 6014 S HERNITAGE AVE 6031 S HORORE ST 6003 S WOOD ST 6625 S WINCHESTER AVE 6156 S HERNITAGE AVE 5604 S HERNITAGE AVE 6219 S HONORE ST 1121 W 63RD ST 6037 S HERNITAGE AVE 6032 S WINCHESTER AVE 6239 S HORORE ST 6037 S HERNITAGE AVE 6032 S WINCHESTER AVE 6033 S WINCHESTER AVE 6032 S HERNITAGE AVE | Owned by City | | RS-3 RS-3 RS-3 RS-3 RS-3 RS-3 RS-3 RS-3 | 15 WEST ENGLEWOOD | Unverified Unverified Partially Verified Partially Verified Partially Verified Unverified Partially Verified Partially Verified Partially Verified Partially Verified Partially Verified | | - |
| 20-18-112-018-0000 20-18-410-016-0000 20-18-420-041-0000 20-18-425-031-0000 20-18-425-031-0000 20-19-204-016-0000 20-19-212-013-0000 20-18-427-022-0000 20-18-417-024-0000 20-18-411-016-0000 20-18-412-002-0000 20-18-212-024-0000 20-18-212-024-0000 20-18-212-024-0000 20-18-213-016-0000 20-18-213-016-0000 20-18-413-016-0000 20-18-413-016-0000 20-18-413-016-0000 20-18-413-016-0000 20-18-413-016-0000 | 6025 S HONORE ST 1821 W 63RD ST 5602 S DAMEN AVE 6043 S WOLCOTT AVE 5944 S MARSHFIELD AVE 6223 S HERNITIAGE AVE 6234 S WOLCOTT AVE 6339 S WOOD ST 6208 S WOOD ST 6208 S WOOD ST 6004 S HERNITIAGE AVE 6004 S HONORE ST 6003 S WOOD ST 6155 S HERNITIAGE AVE 6156 S HERNITIAGE AVE 6165 S HERNITIAGE AVE 60023 S WINCHESTER AVE 6033 S WINCHESTER AVE 6033 S WINCHESTER AVE 6033 S WINCHESTER AVE 6032 S WINCHESTER AVE | Owned by City | | RS-3 RS-3 RS-3 RS-3 RS-3 RS-3 RS-3 RS-3 | 15 WEST ENGLEWOOD | Unverified Unverified Partially Verified Partially Verified Partially Verified Unverified Unverified Unverified Unverified Unverified Partially Verified Partially Verified Unverified | | - |
| 20-18-112-018-0000 20-18-410-016-0000 20-18-420-041-0000 20-18-425-031-0000 20-18-425-031-0000 20-19-212-013-0000 20-19-212-013-0000 20-18-412-024-0000 20-18-412-024-0000 20-18-412-012-0000 20-18-412-002-0000 20-18-225-010-0000 20-18-225-010-0000 20-18-212-024-0000 20-18-212-024-0000 20-18-412-002-0000 20-18-412-002-0000 20-18-413-016-0000 20-18-409-010-0000 20-18-409-010-0000 20-19-212-037-0000 | 6025 S HONORE ST 1821 W 63RD ST 5602 S DAMEN AVE 6043 S WOLCOTT AVE 5944 S MARSHFIELD AVE 6223 S HERNITAGE AVE 6234 S WOLCOTT AVE 6399 S WOOD ST 6208 S WOOD ST 6208 S WOOD ST 6014 S HERNITAGE AVE 6031 S HORORE ST 6003 S WOOD ST 6625 S WINCHESTER AVE 6156 S HERNITAGE AVE 5604 S HERNITAGE AVE 6219 S HONORE ST 1121 W 63RD ST 6037 S HERNITAGE AVE 6032 S WINCHESTER AVE 6239 S HORORE ST 6037 S HERNITAGE AVE 6032 S WINCHESTER AVE 6033 S WINCHESTER AVE 6032 S HERNITAGE AVE | Owned by City | | RS-3 RS-3 RS-3 RS-3 RS-3 RS-3 RS-3 RS-3 | 15 WEST ENGLEWOOD | Unverified Unverified Partially Verified Partially Verified Partially Verified Unverified Partially Verified Unverified | | - |
| 20-18-112-018-0000 20-18-410-016-0000 20-18-406-041-0000 20-18-426-041-0000 20-18-425-031-0000 20-18-425-031-0000 20-19-212-013-0000 20-19-212-013-0000 20-18-412-022-0000 20-18-412-022-0000 20-18-412-022-0000 20-18-412-002-0000 20-18-225-010-0000 20-18-225-010-0000 20-18-220-02000 20-18-212-024-0000 20-18-212-024-0000 20-18-212-024-0000 20-18-213-016-0000 20-18-213-016-0000 20-18-212-038-0000 20-19-212-037-0000 20-19-212-037-0000 20-19-212-037-0000 | 6025 S HONORE ST 1821 W 63RD ST 5602 S DAMEN AVE 6043 S WOLCOTT AVE 5944 S MARSHFIELD AVE 6223 S HERMITAGE AVE 6234 S WOLCOTT AVE 6339 S WOOD ST 6439 S WOOD ST 6439 S WOOD ST 6014 S HERMITAGE AVE 6041 S HONORE ST 6003 S WOOD ST 6014 S HERMITAGE AVE 6052 S WINCHESTER AVE 6156 S HERMITAGE AVE 5604 S HERMITAGE AVE 6037 S HERMITAGE AVE 6037 S HERMITAGE AVE 6032 S WINCHESTER AVE 6326 S HERMITAGE AVE 6036 S HERMITAGE AVE 6037 S HERMITAGE AVE | Owned by City | | RS-3 RS-3 RS-3 RS-3 RS-3 RS-3 RS-3 RS-3 | 15 WEST ENGLEWOOD | Unverified Unverified Partially Verified Partially Verified Partially Verified Unverified | | - |
| 20-18-112-018-0000 20-18-410-016-0000 20-18-420-041-0000 20-18-425-031-0000 20-18-425-031-0000 20-19-204-016-0000 20-19-212-013-0000 20-18-427-022-0000 20-18-417-024-0000 20-18-411-016-0000 20-18-412-002-0000 20-18-412-002-0000 20-18-212-024-0000 20-18-212-024-0000 20-18-213-027-0000 20-18-213-018-010000 20-18-213-018-010000 20-18-213-018-010000 20-18-213-018-0000 20-18-213-018-0000 20-18-213-018-0000 20-18-213-018-0000 20-18-213-018-0000 20-18-213-018-0000 20-18-213-018-0000 | 6025 S HONORE ST 1821 W 63RD ST 5602 S DAMEN AVE 6043 S WOLCOTT AVE 5944 S MARSHFIELD AVE 6223 S HERNITIAGE AVE 6234 S WOLCOTT AVE 6339 S WOOD ST 6208 S WOOD ST 6014 S HERNITIAGE AVE 6015 S HONORE ST 6003 S WOOD ST 6014 S HERNITIAGE AVE 6015 S HONORE ST 6003 S WOOD ST 6156 S HERNITIAGE AVE 6165 S HERNITIAGE AVE 6165 S HERNITIAGE AVE 6019 S HONORE ST 1712 W 63RD ST 6033 S WINCHESTER AVE 6326 S HERNITIAGE AVE 6326 S HERNITIAGE AVE 6326 S HERNITIAGE AVE 6326 S HERNITIAGE AVE 6452 S HERNITIAGE AVE 6645 S ASHLAND AVE | Owned by City | | RS-3 RS-3 RS-3 RS-3 RS-3 RS-3 RS-3 RS-3 | 15 WEST ENGLEWOOD | Unverified Unverified Partially Verified Partially Verified Partially Verified Unverified Partially Verified Unverified | | - |

| 20-18-430-017-0000 | 6212 S MARSHFIELD AVE | Owned by City - | RS-3 | 15 WEST ENGLEWOOD | Unverified - | - |
|------------------------------------------------------------------------------------------------------------------------------------------------------------------------------------------------------------------|-------------------------------------------------------------------------------------------------------------------------------------------------------------------------------------|-----------------------------------------------------------------------------------------------------------------------------------------------------------------------------------------------------|--------------------------------------------------------------|------------------------------------------------------------------------------------------------------------------------|-------------------------------------------------------------------------------------------------------------------------|---------------------------------|
| 20-19-208-034-0000 | 6432 S WINCHESTER AVE | Owned by City - | RS-3 | 15 WEST ENGLEWOOD | Partially Verified - | - |
| 20-18-430-007-0000 | 6231 S PAULINA ST | Owned by City - | RS-3 | 15 WEST ENGLEWOOD | Unverified - | - |
| 20-07-404-001-0000 20-17-407-029-0000 | 1757 W 51ST ST 5942 S HALSTED ST | Owned by City - Owned by City - | B3-1 B2-2 | 16 NEW CITY 16 ENGLEWOOD | Unverified - Unverified - | - |
| 20-16-308-031-0000 | 6038 S UNION AVE | Owned by City - | RS-3 | 16 ENGLEWOOD | Unverified - | _ |
| 20-07-417-013-0000 | 5331 S WINCHESTER AVE | Owned by City - | RS-3 | 16 NEW CITY | Unverified - | - |
| 20-17-406-018-0000 | 5947 S PEORIA ST | Owned by City - | RS-3 | 16 ENGLEWOOD | Unverified - | - |
| 20-17-407-022-0000 | 5912 S HALSTED ST | Owned by City - | B2-2 | 16 ENGLEWOOD | Unverified - | - |
| 20-17-423-073-0000 | 807 W 61ST ST | Owned by City - | B2-2 | 16 ENGLEWOOD | Unverified - | - |
| 20-20-102-003-0000 | 1447 W 63RD ST | Owned by City - | B3-2 | 16 WEST ENGLEWOOD | Partially Verified | 11/15/2005 - |
| 20-17-405-014-0000 | 5923 S SANGAMON ST | Owned by City - | RS-3 | 16 ENGLEWOOD | Unverified - | - |
| 20-17-407-025-0000 | 5920 S HALSTED ST | Owned by City - | B2-2 | 16 ENGLEWOOD | Unverified - | - |
| 20-17-407-004-0000 20-16-300-008-0000 | 815 W 59TH ST 5919 S HALSTED ST | Owned by City - Owned by City - | C1-1 B2-2 | 16 ENGLEWOOD 16 ENGLEWOOD | Unverified - Unverified - | _ |
| 20-16-300-027-0000 | 5918 S EMERALD AVE | Owned by City - | RS-3 | 16 ENGLEWOOD | Unverified - | _ |
| 20-16-300-006-0000 | 5913 S HALSTED ST | Owned by City - | B2-2 | 16 ENGLEWOOD | Unverified - | - |
| 20-17-415-008-0000 | 6031 S GREEN ST | Owned by City - | RS-3 | 16 ENGLEWOOD | Verified | 7/28/1999 - |
| 20-16-307-018-0000 | 740 W 60TH PL | Owned by City - | RS-3 | 16 ENGLEWOOD | Unverified - | - |
| 20-16-307-002-0000 | 6011 S HALSTED ST | Owned by City - | B2-2 | 16 ENGLEWOOD | Unverified - | - |
| 20-16-307-016-0000 | 715 W 60TH ST | Owned by City - | RS-3 | 16 ENGLEWOOD | Unverified - | - |
| 20-17-407-031-0000 | 5948 S HALSTED ST | Owned by City - | B2-2 | 16 ENGLEWOOD | Unverified - | - |
| 20-16-300-018-0000 | 5949 S HALSTED ST | Owned by City - | B2-2 | 16 ENGLEWOOD | Unverified - | - |
| 20-17-405-036-0000 20-07-429-029-0000 | 5932 S PEORIA ST 5436 S PAULINA ST | Owned by City - Owned by City - | RS-3 RS-3 | 16 ENGLEWOOD 16 NEW CITY | Unverified - Unverified - | - |
| 20-20-205-031-0000 | 6356 S PEORIA ST | Owned by City - | RT-4 | 16 ENGLEWOOD | Unverified - | |
| 20-16-324-034-0000 | 706 W 63RD ST | Owned by City - | PD 74 | 16 ENGLEWOOD | Unverified - | _ |
| 20-17-431-002-0000 | 6217 S GREEN ST | Owned by City - | C1-3 | 16 ENGLEWOOD | Unverified - | - |
| 20-16-318-080-0000 | 6150 S WALLACE ST | Owned by City - | RS-3 | 16 ENGLEWOOD | Unverified - | - |
| 20-17-423-058-0000 | 806 W 63RD ST | Owned by City - | PD 1227 | 16 ENGLEWOOD | Unverified - | - |
| 20-16-315-104-0000 | 6123 S HALSTED ST | Owned by City - | B2-2 | 16 ENGLEWOOD | Unverified - | - |
| 20-17-415-031-0000 | 6050 S HALSTED ST | Owned by City - | B2-2 | 16 ENGLEWOOD | Unverified - | - |
| 20-07-305-026-0000 | 2019 W JAMES ST | Owned by City - | RS-3 | 16 NEW CITY | Unverified - | |
| 19-13-311-016-0000 | 6049 S WHIPPLE ST | Owned by City - | RS-3 | 16 CHICAGO LAWN | Verified | 7/29/1997 - |
| 20-17-305-014-0000 | 5922 S ADA ST | Owned by City - | RS-3 | 16 WEST ENGLEWOOD 16 ENGLEWOOD | Verified | 3/19/1991 - |
| 20-17-406-043-0000 20-16-300-042-0000 | 5944 S GREEN ST 734 W 60TH ST | Owned by City - Owned by City - | RS-3 B2-2 | 16 ENGLEWOOD | Partially Verified - Partially Verified - | |
| 20-20-408-014-0000 | 6833 S RACINE AVE | Owned by City - | B1-1 | 16 ENGLEWOOD | Verified | 5/21/1975 - |
| 20-20-214-009-0000 | 6427 S PEORIA ST | Owned by City - | RT-4 | 16 ENGLEWOOD | Partially Verified - | |
| 20-16-318-016-0000 | 725 W 61ST PL | Owned by City - | RS-3 | 16 ENGLEWOOD | Partially Verified - | - |
| 20-16-309-028-0000 | 644 W 61ST ST | Owned by City - | RS-3 | 16 ENGLEWOOD | Partially Verified - | - |
| 20-17-400-047-0000 | 5950 S RACINE AVE | Owned by City - | C1-1 | 16 WEST ENGLEWOOD | Partially Verified | 2/17/1970 - |
| 20-08-308-024-0000 | 5212 S JUSTINE ST | Owned by City - | RS-3 | 16 NEW CITY | Verified | 6/16/2004 - |
| 20-20-317-002-0000 | 1519 W 69TH ST | Owned by City - | RS-3 | 16 WEST ENGLEWOOD | Verified | 3/1/2000 - |
| 20-20-308-009-0000 | 6831 S ASHLAND AVE | Owned by City - | C1-2 | 16 WEST ENGLEWOOD | Verified | 2/14/2002 - |
| 20-17-218-024-0000 | 5759 S ABERDEEN ST | Owned by City - | RS-3 | 16 ENGLEWOOD | Verified | 5/24/1989 - |
| 20-17-128-008-0000 | 5830 S ADA ST | Owned by City - Owned by City - | M1-1 C2-2 | 16 WEST ENGLEWOOD 16 WEST ENGLEWOOD | Unverified - Unverified - | - |
| 20-18-223-042-0000 20-17-419-012-0000 | 5720 S ASHLAND AVE 6125 S CARPENTER ST | Owned by City - | RS-3 | 16 ENGLEWOOD | Unverified - | - |
| 20-17-321-040-0000 | 6134 S THROOP ST | Owned by City - | RS-3 | 16 WEST ENGLEWOOD | Unverified - | _ |
| 20-17-128-017-0000 | 1336 W 59TH ST | Owned by City - | C2-1 | 16 WEST ENGLEWOOD | Unverified - | - |
| 20-18-207-001-0000 | 1625 W GARFIELD BLVD | Owned by City - | B3-2 | 16 WEST ENGLEWOOD | Unverified - | - |
| 20-17-332-036-0000 | 1206 W 63RD ST | Owned by City - | C1-2 | 16 WEST ENGLEWOOD | Unverified - | - |
| 20-17-115-044-0000 | 5650 S RACINE AVE | Owned by City - | B1-1 | 16 WEST ENGLEWOOD | Unverified - | - |
| 20-17-116-011-0000 | 5725 S ASHLAND AVE | Owned by City - | PD 1142 | 16 WEST ENGLEWOOD | Unverified - | - |
| 20-17-410-039-0000 | 1044 W 61ST ST | Owned by City - | RS-3 | 16 ENGLEWOOD | Unverified - | - |
| 20-17-314-005-0000 20-07-426-014-0000 | 6011 S THROOP ST 5435 S WOLCOTT AVE | Owned by City - Owned by City - | RS-3 RS-3 | 16 WEST ENGLEWOOD 16 NEW CITY | Unverified - Unverified - | - |
| 20-07-420-014-0000 | 5242 S WINCHESTER AVE | Owned by City - | RS-3 | 16 NEW CITY | Unverified - | _ |
| 20-17-223-015-0000 | 5745 S GREEN ST | Owned by City - | RS-3 | 16 ENGLEWOOD | Unverified - | - |
| 20-17-211-032-0000 | 5624 S MORGAN ST | Owned by City - | RS-3 | 16 ENGLEWOOD | Unverified - | - |
| 20-17-212-008-0000 | 5621 S MORGAN ST | Owned by City - | RS-3 | 16 ENGLEWOOD | Unverified - | - |
| 20-07-420-011-0000 | 5357 S WOOD ST | Owned by City - | RS-3 | 16 NEW CITY | Verified | 7/3/2017 - |
| 20-19-313-017-0000 | 2214 W 69TH ST | Owned by City - | M1-1 | 16 CHICAGO LAWN | Unverified - | - |
| 20-19-402-039-0000 | 6740 S HONORE ST | Owned by City - | RS-3 | 16 WEST ENGLEWOOD | Unverified - | - |
| 20-20-402-009-0000 | 6723 S ABERDEEN ST | Owned by City - | RS-3 | 16 ENGLEWOOD | Unverified - | 7/5/2005 |
| 20-19-207-034-0000 20-20-309-002-0000 | 1619 W 63RD ST 6803 S JUSTINE ST | Owned by City - Owned by City - | C1-2 RS-3 | 16 WEST ENGLEWOOD 16 WEST ENGLEWOOD | Verified Unverified - | 7/5/2005 - |
| 20-20-410-004-0000 | 6807 S ABERDEEN ST | Owned by City - | RS-3 | 16 ENGLEWOOD | Unverified - | _ |
| 20-20-113-017-0000 | 6543 S JUSTINE ST | Owned by City - | RS-3 | 16 WEST ENGLEWOOD | Unverified - | - |
| 20-20-224-035-0000 | 1148 W MARQUETTE RD | Owned by City - | B3-1 | 16 ENGLEWOOD | Unverified - | - |
| 20-20-116-035-0000 | 1538 W MARQUETTE RD | Owned by City - | RS-3 | 16 WEST ENGLEWOOD | Unverified - | - |
| 20-20-201-051-0000 | 6316 S ABERDEEN ST | Owned by City - | RS-3 | 16 ENGLEWOOD | Unverified - | - |
| 20-20-202-004-0000 | 1051 W 63RD ST | Owned by City - | C1-2 | 16 ENGLEWOOD | Unverified - | - |
| 20-20-101-005-0000 | 1509 W 63RD ST | Owned by City - | B3-2 | 16 WEST ENGLEWOOD 16 WEST ENGLEWOOD | Unverified - Unverified - | - |
| 20-20-101-016-0000 | 6333 S JUSTINE ST | Owned by City - | RS-3 | | | - |
| 20-20-202-017-0000 20-20-202-025-0000 | 6343 S ABERDEEN ST 6322 S CARPENTER ST | Owned by City - Owned by City - | RS-3 RS-3 | 16 ENGLEWOOD 16 ENGLEWOOD | Unverified - Unverified - | - |
| 20-19-128-029-0000 | 6618 S SEELEY AVE | Owned by City - | RS-3 | 16 WEST ENGLEWOOD | Verified | 10/2/2016 - |
| 20-07-401-042-0000 | 5146 S WOLCOTT AVE | Owned by City - | RS-3 | 16 NEW CITY | Unverified - | , -, |
| 20-16-300-011-0000 | 5928 S HALSTED ST | Owned by City - | B2-2 | 16 ENGLEWOOD | Verified | 6/7/2005 - |
| 20-07-415-025-0000 | 5202 S ASHLAND AVE | Owned by City - | C1-2 | 16 NEW CITY | Unverified - | - |
| 20-16-300-023-0000 | 739 W 59TH ST | Owned by City - | B2-2 | 16 ENGLEWOOD | Unverified - | - |
| 20-16-300-021-0000 | 5965 S HALSTED ST | Owned by City - | B2-2 | 16 ENGLEWOOD | Verified | 5/21/2004 - |
| 20-17-407-032-0000 | 5950 S HALSTED ST | Owned by City - | B2-2 | 16 ENGLEWOOD | Unverified - | - |
| 20-16-300-013-0000 20-17-431-001-0000 | 5935 S HALSTED ST 6215 S GREEN ST | Owned by City - Owned by City - | B2-2 C1-3 | 16 ENGLEWOOD 16 ENGLEWOOD | Unverified - Unverified - | - |
| 20-17-431-001-0000 | 6215 S GREEN ST 611 W 61ST PL | Owned by City - | RS-3 | 16 ENGLEWOOD | Unverified - | - |
| | | Owned by City - | B2-2 | 16 ENGLEWOOD | Unverified - | - |
| 20-17-423-044-0000 | 6122 S HALSTED ST | , | B2-2 | 16 ENGLEWOOD | Unverified - | - |
| | 6122 S HALSTED ST 807 W 61ST ST | Owned by City - | | 16 ENGLEWOOD | | |
| 20-17-423-044-0000 | | Owned by City - Owned by City - | B2-2 | 10 LINGLEWOOD | Unverified - | - |
| 20-17-423-044-0000 20-17-423-065-0000 20-17-423-069-0000 20-16-315-090-0000 | 807 W 61ST ST 807 W 61ST ST 751 W 61ST ST | Owned by City - Owned by City - | B2-2 | 16 ENGLEWOOD | Unverified - | - |
| 20-17-423-044-0000 20-17-423-065-0000 20-17-423-069-0000 20-16-315-090-0000 20-17-421-022-0000 | 807 W 61ST ST 807 W 61ST ST 751 W 61ST ST 6106 S PEORIA ST | Owned by City - Owned by City - Owned by City - | B2-2 RS-3 | 16 ENGLEWOOD 16 ENGLEWOOD | Unverified - Unverified - | - - - |
| 20-17-423-044-0000 20-17-423-065-0000 20-17-423-069-0000 20-16-315-090-0000 20-17-421-022-0000 20-16-315-087-0000 | 807 W 61ST ST 807 W 61ST ST 751 W 61ST ST 6106 S PEORIA ST 751 W 61ST ST | Owned by City - Owned by City - Owned by City - Owned by City - | B2-2 RS-3 B2-2 | 16 ENGLEWOOD 16 ENGLEWOOD 16 ENGLEWOOD | Unverified - Unverified - Unverified - | - - - - |
| 20-17-423-044-0000 20-17-423-065-0000 20-17-423-069-0000 20-16-315-090-0000 20-17-421-022-0000 20-16-315-087-0000 20-17-323-004-0000 | 807 W 61ST ST 807 W 61ST ST 751 W 61ST ST 6106 S PEORIA ST 751 W 61ST ST 6149 S THROOP ST | Owned by City - Owned by City - Owned by City - Owned by City - Owned by City Y | B2-2 RS-3 B2-2 RS-3 | 16 ENGLEWOOD 16 ENGLEWOOD 16 ENGLEWOOD 16 WEST ENGLEWOOD | Unverified - Unverified - Unverified - Partially Verified - | - - - - 4 for food |
| 20-17-423-044-0000 20-17-423-065-0000 20-17-423-069-0000 20-16-315-090-0000 20-17-421-022-0000 20-16-315-087-0000 20-17-323-004-0000 20-17-229-029-0000 | 807 W 615T ST 807 W 615T ST 751 W 615T ST 6106 S PEORIA ST 751 W 615T ST 6149 S THROOP ST 924 W 59TH ST | Owned by City - Owned by City - Owned by City - Owned by City - Owned by City Y Owned by City - | B2-2 RS-3 B2-2 RS-3 B3-1 | 16 ENGLEWOOD 16 ENGLEWOOD 16 ENGLEWOOD 16 WEST ENGLEWOOD 16 ENGLEWOOD | Unverified - Unverified - Unverified - Partially Verified - Verified | - - - - 4/25/2006 - |
| 20-17-423-044-0000 20-17-423-065-0000 20-17-423-069-0000 20-16-315-090-0000 20-17-421-022-0000 20-16-315-087-0000 20-17-323-004-0000 20-17-229-029-0000 20-16-309-034-0000 | 807 W 61ST ST 807 W 61ST ST 751 W 61ST ST 6106 S PEORIA ST 751 W 61ST ST 6149 S THROOP ST 924 W 59TH ST 6032 S WALLACE ST | Owned by City - | B2-2 RS-3 B2-2 RS-3 B3-1 RS-3 | 16 ENGLEWOOD 16 ENGLEWOOD 16 WEST ENGLEWOOD 16 ENGLEWOOD 16 ENGLEWOOD 16 ENGLEWOOD | Unverified - Unverified - Unverified - Partially Verified - Verified Partially Verified - | - |
| 20-17-423-044-0000 20-17-423-055-0000 20-17-423-065-0000 20-16-315-090-0000 20-17-421-022-0000 20-17-323-004-0000 20-17-323-004-0000 20-17-229-029-0000 20-16-309-034-0000 20-17-129-013-0000 | 807 W 615T ST 807 W 615T ST 751 W 615T ST 6106 S PEORIA ST 751 W 615T ST 6149 S THROOP ST 924 W 59TH ST 6032 S WALLACE ST 5842 S THROOP ST | Owned by City - Owned by City Y Owned by City - Owned by City - Owned by City - | B2-2 RS-3 B2-2 RS-3 B3-1 | 16 ENGLEWOOD 16 ENGLEWOOD 16 ENGLEWOOD 16 WEST ENGLEWOOD 16 ENGLEWOOD 16 ENGLEWOOD 16 WEST ENGLEWOOD | Unverified - Unverified - Unverified - Partially Verified - Verified - Verified - Verified | 4/25/2006 - 5/13/1999 - |
| 20-17-423-044-0000 20-17-423-065-0000 20-17-423-069-0000 20-16-315-090-0000 20-17-421-022-0000 20-16-315-087-0000 20-17-323-004-0000 20-17-229-029-0000 20-16-309-034-0000 | 807 W 61ST ST 807 W 61ST ST 751 W 61ST ST 6106 S PEORIA ST 751 W 61ST ST 6149 S THROOP ST 924 W 59TH ST 6032 S WALLACE ST | Owned by City - | B2-2 RS-3 B2-2 RS-3 B3-1 RS-3 M1-1 | 16 ENGLEWOOD 16 ENGLEWOOD 16 WEST ENGLEWOOD 16 ENGLEWOOD 16 ENGLEWOOD 16 ENGLEWOOD | Unverified - Unverified - Unverified - Partially Verified - Verified Partially Verified - | - |
| 20-17-423-044-0000 20-17-423-065-0000 20-17-423-069-0000 20-16-315-090-0000 20-16-315-090-0000 20-16-315-087-0000 20-17-323-004-0000 20-16-309-034-0000 20-16-309-034-0000 20-17-129-013-0000 20-16-318-010-0000 | 807 W 615T ST 807 W 615T ST 751 W 615T ST 6106 S PEORIA ST 751 W 615T ST 6149 S THROOP ST 924 W 59TH ST 6032 S WALLACE ST 5842 S THROOP ST 725 W 615T PL | Owned by City | B2-2 RS-3 B2-2 RS-3 B3-1 RS-3 M1-1 RS-3 | 16 ENGLEWOOD 16 ENGLEWOOD 16 ENGLEWOOD 16 WEST ENGLEWOOD 16 ENGLEWOOD 16 ENGLEWOOD 16 WEST ENGLEWOOD 16 WEST ENGLEWOOD | Unverified - Unverified - Unverified - Partially Verified - Verified Partially Verified - Verified Partially Verified - | - |

| 20-17-329-026-0000 | 6220 S ADA ST | Owned by City - | RT-4 | 16 WEST ENGLEWOOD | Verified | 11/9/1989 - |
|--------------------------------------------------------------------------------------|----------------------------------------------------------|-------------------------------------------------|----------------------|-------------------------------------------------------------|--------------------------|---------------------------------------|
| 20-19-128-022-0000 | 6657 S HOYNE AVE | Owned by City - | RS-3 | 16 WEST ENGLEWOOD | Verified | 7/31/1992 - |
| 20-17-401-012-0000 | 5913 S MAY ST | Owned by City - | B3-1 | 16 ENGLEWOOD | Verified | 3/25/1976 - |
| 20-17-304-017-0000 | 5931 S LOOMIS BLVD | Owned by City - | RS-3 | 16 WEST ENGLEWOOD | Verified | 9/27/1994 - |
| 20-17-128-014-0000 | 1346 W 59TH ST | Owned by City - | M1-1 | 16 WEST ENGLEWOOD | Unverified | |
| 20-17-417-034-0000 | 6146 S ABERDEEN ST | Owned by City - | RS-3 | 16 ENGLEWOOD | Unverified | |
| 20-17-229-017-0000 | 5808 S PEORIA ST | Owned by City - | RS-3 | 16 ENGLEWOOD | Unverified | |
| 20-17-105-024-0000 | 5524 S THROOP ST | Owned by City - | RS-3 | 16 WEST ENGLEWOOD | Unverified | |
| 20-17-109-025-0000 | 5606 S LAFLIN ST | Owned by City - | RS-3 | 16 WEST ENGLEWOOD | Unverified | |
| 20-17-408-001-0000 | 6001 S RACINE AVE | Owned by City - | B1-1 | 16 ENGLEWOOD | Unverified | |
| 20-17-307-037-0000 | 5942 S RACINE AVE | Owned by City - | C1-1 | 16 WEST ENGLEWOOD | Unverified | |
| 20-17-130-019-0000 | 5835 S THROOP ST | Owned by City - | M1-1 | 16 WEST ENGLEWOOD | Unverified | |
| 20-17-130-034-0000 | 1238 W 59TH ST | Owned by City - | M1-1 | 16 WEST ENGLEWOOD | Verified | 12/2/1996 - |
| 20-17-110-018-0000 | 5643 S LAFLIN ST | Owned by City - | RS-3 | 16 WEST ENGLEWOOD | Unverified | _ |
| 20-17-331-028-0000 | 6236 S ELIZABETH ST | Owned by City - | RS-3 | 16 WEST ENGLEWOOD | Unverified | _ |
| 20-17-313-006-0000 | 6047 S ADA ST | Owned by City - | RS-3 | 16 WEST ENGLEWOOD | Unverified | _ |
| 20-17-313-011-0000 | 6059 S ADA ST | Owned by City - | RS-3 | 16 WEST ENGLEWOOD | Unverified | _ |
| 20-17-118-020-0000 | 5751 S LAFLIN ST | Owned by City - | RS-3 | 16 WEST ENGLEWOOD | Unverified | _ |
| 20-17-122-003-0000 | 5709 S THROOP ST | Owned by City - | RS-3 | 16 WEST ENGLEWOOD | Unverified | _ |
| 20-17-122-018-0000 | 5741 S THROOP ST | Owned by City - | RS-3 | 16 WEST ENGLEWOOD | Unverified | _ |
| 20-07-421-043-0000 | 5346 S PAULINA ST | Owned by City - | RS-3 | 16 NEW CITY | Unverified | _ |
| 20-07-425-032-0000 | 5432 S WOLCOTT AVE | Owned by City - | RS-3 | 16 NEW CITY | Unverified | _ |
| 20-07-409-015-0000 | 5235 S WINCHESTER AVE | Owned by City - | RS-3 | 16 NEW CITY | Unverified | _ |
| 20-07-412-012-0000 | 5229 S WOOD ST | Owned by City - | RS-3 | 16 NEW CITY | Unverified | _ |
| 20-08-308-003-0000 | 5204 S ASHLAND AVE | Owned by City - | C1-2 | 16 NEW CITY | Unverified | _ |
| 20-17-227-012-0000 | 5835 S CARPENTER ST | Owned by City - | RS-3 | 16 ENGLEWOOD | Unverified | _ |
| 20-17-208-008-0000 | 5619 S RACINE AVE | Owned by City - | B3-2 | 16 ENGLEWOOD | Unverified | |
| 20-17-203-003-0000 | 5626 S MORGAN ST | Owned by City - | RS-3 | 16 ENGLEWOOD | Unverified | |
| 20-17-217-033-0000 | 5721 S MAY ST | Owned by City - | RS-3 | 16 ENGLEWOOD | Unverified | |
| 20-19-404-030-0000 | 6752 S HERMITAGE AVE | Owned by City - | RS-3 | 16 WEST ENGLEWOOD | Unverified | |
| 20-20-104-011-0000 | 6330 S ADA ST | Owned by City - | RT-4 | 16 WEST ENGLEWOOD | Unverified | |
| 20-20-209-035-0000 | 6436 S ABERDEEN ST | | RS-3 | 16 ENGLEWOOD | Unverified | |
| 20-20-209-035-0000 | 6710 S MARSHFIELD AVE | Owned by City - Owned by City - | RS-3 | 16 WEST ENGLEWOOD | Unverified | - |
| 20-19-406-027-0000 | 6533 S MAY ST | Owned by City - | RS-3 | 16 ENGLEWOOD | Unverified | - |
| | 6939 S JUSTINE ST | | | 16 WEST ENGLEWOOD | | - |
| 20-20-317-019-0000 20-20-113-023-0000 | | Owned by City - | RS-3 | | Unverified | - |
| | 6500 S LAFLIN ST 6324 S HOYNE AVE | Owned by City - Owned by City - | RS-3 | 16 WEST ENGLEWOOD | Unverified | - |
| 20-19-105-031-0000 | | | RS-3 | 16 WEST ENGLEWOOD | Unverified Unverified | - |
| 20-20-224-034-0000 | 1151 W MARQUETTE RD | Owned by City - | B3-1 | 16 ENGLEWOOD | | - |
| 20-20-301-026-0000 | 6753 S JUSTINE ST | Owned by City - | RS-3 | 16 WEST ENGLEWOOD | Unverified | - |
| 20-20-303-023-0000 | 6747 S BISHOP ST | Owned by City - | RS-3 | 16 WEST ENGLEWOOD | Unverified | |
| 20-20-202-010-0000 | 6318 S ABERDEEN ST | Owned by City - | RS-3 | 16 ENGLEWOOD | Unverified | |
| 20-07-403-014-0000 | 5123 S HONORE ST | Owned by City - | RS-3 | 16 NEW CITY | Unverified | - |
| 20-16-309-035-0000 | 6034 S WALLACE ST | Owned by City - | RS-3 | 16 ENGLEWOOD | Unverified | - |
| 20-17-405-041-0000 | 5946 S PEORIA ST | Owned by City - | RS-3 | 16 ENGLEWOOD | Unverified | - |
| 20-17-407-026-0000 | 5926 S HALSTED ST | Owned by City - | B2-2 | 16 ENGLEWOOD | Unverified | - |
| 20-17-407-028-0000 | 5940 S HALSTED ST | Owned by City - | B2-2 | 16 ENGLEWOOD | Unverified | - |
| 20-17-230-015-0000 | 5800 S ADA ST | Owned by City - | M1-1 | 16 WEST ENGLEWOOD | Partially Verified | - |
| 20-17-423-050-0000 | 6134 S HALSTED ST | Owned by City - | B2-2 | 16 ENGLEWOOD | Unverified | - |
| 20-17-423-054-0000 | 806 W 63RD ST | Owned by City - | PD 1227 | 16 ENGLEWOOD | Unverified | - |
| 20-17-407-023-0000 | 5916 S HALSTED ST | Owned by City - | B2-2 | 16 ENGLEWOOD | Unverified | - |
| 20-17-407-021-0000 | 5910 S HALSTED ST | Owned by City - | B2-2 | 16 ENGLEWOOD | Unverified | - |
| 20-17-415-007-0000 | 6031 S GREEN ST | Owned by City - | RS-3 | 16 ENGLEWOOD | Unverified | |
| 20-16-307-011-0000 | 729 W 60TH ST | Owned by City - | RS-3 | 16 ENGLEWOOD | Unverified | |
| 20-17-407-033-0000 | 5954 S HALSTED ST | Owned by City - | B2-2 | 16 ENGLEWOOD | Unverified | |
| 20-16-300-017-0000 | 5945 S HALSTED ST | Owned by City - | B2-2 | 16 ENGLEWOOD | Unverified | |
| 20-16-300-012-0000 | 5933 S HALSTED ST | Owned by City - | B2-2 | 16 ENGLEWOOD | Verified | 8/16/2005 - |
| 20-16-321-043-0000 | 649 W 62ND ST | Owned by City - | RS-3 | 16 ENGLEWOOD | Unverified | |
| 20-17-423-055-0000 | 806 W 63RD ST | Owned by City - | PD 1227 | 16 ENGLEWOOD | Unverified | |
| 20-17-423-045-0000 | 6124 S HALSTED ST | Owned by City - | B2-2 | 16 ENGLEWOOD | Unverified | |
| 20-17-423-062-0000 | 6114 S HALSTED ST | Owned by City - | B2-2 | 16 ENGLEWOOD | Unverified | |
| 20-16-315-095-0000 | 6111 S HALSTED ST | Owned by City - | B2-2 | 16 ENGLEWOOD | Unverified | |
| 20-17-415-030-0000 | 6048 S HALSTED ST | Owned by City - | B2-2 | 16 ENGLEWOOD | Unverified | |
| 20-07-322-003-0000 | 5407 S HOYNE AVE | Owned by City - | RS-3 | 16 NEW CITY | Unverified | |
| 20-07-404-010-0000 | 1733 W 51ST ST | Owned by City - | B3-1 | 16 NEW CITY | Verified | 11/21/1998 - |
| 20-17-424-004-0000 | 6213 S RACINE AVE | Owned by City - | C1-1 | 16 ENGLEWOOD | Verified | 9/23/1997 - |
| 20-17-116-002-0000 | 5705 S ASHLAND AVE | Owned by City - | C2-2 | 16 WEST ENGLEWOOD | Verified | 10/19/1999 - |
| 20-16-307-004-0000 | 6023 S HALSTED ST | Owned by City - | B2-2 | 16 ENGLEWOOD | Partially Verified | |
| 20-17-123-043-0000 | 5754 S RACINE AVE | Owned by City - | B1-1 | 16 WEST ENGLEWOOD | Verified | 6/26/2002 - |
| 20-20-214-006-0000 | 6417 S PEORIA ST | Owned by City - | RT-4 | 16 ENGLEWOOD | Partially Verified | |
| 20-16-321-049-0000 | 629 W 62ND ST | Owned by City - | RS-3 | 16 ENGLEWOOD | Partially Verified | |
| 20-16-318-094-0000 | 6141 S HALSTED ST | Owned by City - | C1-2 | 16 ENGLEWOOD | Partially Verified | |
| 20-16-318-063-0000 | 600 W 62ND ST | Owned by City - | RS-3 | 16 ENGLEWOOD | Partially Verified | |
| 20-07-403-034-0000 | 5130 S WOOD ST | Owned by City - | RS-3 | 16 NEW CITY | Verified | 2/23/2016 - |
| 20-16-318-013-0000 | 725 W 61ST PL | Owned by City - | RS-3 | 16 ENGLEWOOD | | |
| 20-17-421-001-0000 | 6101 S SANGAMON ST | Owned by City - | RS-3 | 16 ENGLEWOOD | | |
| 20-17-414-015-0000 | 6035 S PEORIA ST | Owned by City - | RS-3 | 16 ENGLEWOOD | | |
| 20-17-324-007-0000 | 6153 S ELIZABETH ST | Owned by City - | RS-3 | 16 WEST ENGLEWOOD | Verified | 3/12/1982 - |
| 20-17-123-027-0000 | 5704 S RACINE AVE | Owned by City - | B1-1 | 16 WEST ENGLEWOOD | Unverified | |
| 20-17-125-011-0000 | 5843 S JUSTINE ST | Owned by City - | M1-1 | 16 WEST ENGLEWOOD | Unverified | |
| 20-17-128-013-0000 | 1348 W 59TH ST | Owned by City - | M1-1 | 16 WEST ENGLEWOOD | Unverified | |
| 20-17-418-013-0000 | 6121 S ABERDEEN ST | Owned by City - | RS-3 | 16 ENGLEWOOD | Unverified | |
| 20-17-418-021-0000 | 6143 S ABERDEEN ST | Owned by City - | RS-3 | 16 ENGLEWOOD | Unverified | |
| 20-17-102-036-0000 | 1457 W GARFIELD BLVD | Owned by City - | RT-4 | 16 WEST ENGLEWOOD | Unverified | |
| 20-17-321-048-0000 | 6152 S THROOP ST | Owned by City - | RS-3 | 16 WEST ENGLEWOOD | Unverified | |
| 20-17-109-015-0000 | 5639 S JUSTINE ST | Owned by City - | RS-3 | 16 WEST ENGLEWOOD | Unverified | |
| 20-17-307-035-0000 | 5938 S RACINE AVE | Owned by City - | C1-1 | 16 WEST ENGLEWOOD | Unverified | |
| 20-17-114-001-0000 | 5601 S THROOP ST | Owned by City - | RS-3 | 16 WEST ENGLEWOOD | Unverified | |
| 20-17-426-004-0000 | 6209 S ABERDEEN ST | Owned by City - | RS-3 | 16 ENGLEWOOD | Unverified | |
| 20-18-400-027-0000 | 5914 S WINCHESTER AVE | Owned by City - | RS-3 | 16 WEST ENGLEWOOD | Unverified | |
| 20-17-116-012-0000 | 5737 S ASHLAND AVE | Owned by City - | PD 1142 | 16 WEST ENGLEWOOD | Unverified | |
| 20-17-400-027-0000 | 5955 S RACINE AVE | Owned by City - | RS-3 | 16 ENGLEWOOD | Unverified | |
| 20-17-401-007-0000 | 1111 W 59TH ST | Owned by City - | B3-1 | 16 ENGLEWOOD | Unverified | |
| 20-07-425-011-0000 | 5429 S WINCHESTER AVE | Owned by City - | RS-3 | 16 NEW CITY | Unverified | |
| 20-17-209-014-0000 | 5633 S MAY ST | Owned by City - | RS-3 | 16 ENGLEWOOD | Unverified | |
| 20-07-401-039-0000 | 5140 S WOLCOTT AVE | Owned by City - | RS-3 | 16 NEW CITY | Verified | 9/21/2017 - |
| | 2038 W 68TH PL | Owned by City - | RS-2 | 16 WEST ENGLEWOOD | Unverified | |
| 20-19-316-029-0000 | | | RS-3 | 16 WEST ENGLEWOOD | Unverified | |
| 20-19-316-029-0000 20-19-401-018-0000 | 6735 S WINCHESTER AVE | Owned by City - | | | | |
| | 6735 S WINCHESTER AVE 6810 S JUSTINE ST | Owned by City - Owned by City - | RS-3 | 16 WEST ENGLEWOOD | Unverified | |
| 20-19-401-018-0000 | | | | | Unverified Unverified | - - |
| 20-19-401-018-0000 20-20-308-019-0000 20-20-107-001-0000 20-20-316-040-0000 | 6810 S JUSTINE ST 1225 W 63RD ST 6950 S JUSTINE ST | Owned by City - Owned by City - Owned by City - | RS-3 C1-2 RS-3 | 16 WEST ENGLEWOOD 16 WEST ENGLEWOOD 16 WEST ENGLEWOOD | Unverified Unverified | - - - |
| 20-19-401-018-0000 20-20-308-019-0000 20-20-107-001-0000 | 6810 S JUSTINE ST 1225 W 63RD ST | Owned by City - Owned by City - | RS-3 C1-2 | 16 WEST ENGLEWOOD 16 WEST ENGLEWOOD | Unverified | · · · · · · · · · · · · · · · · · · · |

| 20-19-106-025-0000 | 6351 S HOYNE AVE | Owned by City - | RS-3 | 16 WEST ENGLEWOOD | Unverified - | - |
|------------------------------------------|----------------------------------------|------------------------------------|--------------|-------------------------------------|------------------------------|----------------------------|
| 20-20-225-038-0000 | 1122 W MARQUETTE RD | Owned by City - | RS-3 | 16 ENGLEWOOD | Unverified - | - |
| 20-20-101-003-0000 | 1515 W 63RD ST | Owned by City - | B3-2 | 16 WEST ENGLEWOOD | Unverified - | - |
| 20-17-221-025-0000 | 5716 S PEORIA ST | Owned by City - | RS-3 | 16 ENGLEWOOD | Partially Verified - | - |
| 20-07-303-012-0000 | 2029 W 51ST ST | Owned by City - | B3-1 | 16 NEW CITY | Verified | 4/20/1995 - |
| 20-07-323-003-0000 | 5407 S SEELEY AVE | Owned by City - | RS-3 | 16 NEW CITY | Unverified - | - |
| 20-16-318-008-0000 | 725 W 61ST PL | Owned by City - | RS-3 | 16 ENGLEWOOD | Unverified - | - |
| 20-07-416-022-0000 | 5355 S DAMEN AVE | Owned by City - | RS-3 | 16 NEW CITY | Unverified - | - |
| 20-16-300-009-0000 | 5919 S HALSTED ST | Owned by City - | B2-2 | 16 ENGLEWOOD | Unverified - | - |
| 20-17-404-003-0000 | 949 W 59TH ST | Owned by City - | B3-1 | 16 ENGLEWOOD | Unverified - | - |
| 20-17-404-007-0000 | 941 W 59TH ST | Owned by City - | B3-1 | 16 ENGLEWOOD | Unverified - | - |
| 20-16-307-026-0000 | 718 W 60TH PL | Owned by City - | RS-3 | 16 ENGLEWOOD | Unverified - | - |
| 20-17-414-002-0000 | 6003 S PEORIA ST | Owned by City - | RS-3 | 16 ENGLEWOOD | Unverified - | - |
| 20-20-214-008-0000 | 6423 S PEORIA ST | Owned by City - | RT-4 | 16 ENGLEWOOD | Unverified - | - |
| 20-20-204-030-0000 | 6332 S SANGAMON ST | Owned by City - | RT-4 | 16 ENGLEWOOD | Unverified - | - |
| 20-16-321-090-0000 | 610 W ENGLEWOOD AVE | Owned by City - | RS-3 | 16 ENGLEWOOD | Unverified - | - |
| 20-16-318-076-0000 | 618 W 62ND ST | Owned by City - | RS-3 | 16 ENGLEWOOD | Unverified - | - |
| 20-16-318-027-0000 | 715 W 61ST PL | Owned by City - | RS-3 | 16 ENGLEWOOD | Verified | 5/27/1975 - |
| 20-16-315-103-0000 | 6119 S HALSTED ST | Owned by City - | B2-2 | 16 ENGLEWOOD | Unverified - | - |
| 20-16-315-099-0000 | 751 W 61ST ST | Owned by City - | B2-2 | 16 ENGLEWOOD | Unverified - | - |
| 20-16-315-068-0000 | 622 W 61ST PL | Owned by City - | RS-3 | 16 ENGLEWOOD | Unverified - | - |
| 20-16-308-002-0000 | 6035 S HALSTED ST | Owned by City - | B2-2 | 16 ENGLEWOOD | Unverified - | - |
| 20-16-309-030-0000 | 638 W 61ST ST | Owned by City - | RS-3 | 16 ENGLEWOOD | Unverified - | - |
| 20-07-303-037-0000 | 2020 W 51ST PL | Owned by City - | RS-3 | 16 NEW CITY | Unverified - | |
| 20-07-306-020-0000 | 5134 S DAMEN AVE | Owned by City - | B3-1 | 16 NEW CITY | Verified | 7/29/1997 - |
| 20-17-414-010-0000 | 6023 S PEORIA ST | Owned by City - | RS-3 | 16 ENGLEWOOD | Partially Verified - | |
| 20-17-303-031-0000 | 5952 S LOOMIS BLVD | Owned by City - | RS-3 | 16 WEST ENGLEWOOD | Verified | 9/5/2006 - |
| 20-16-321-054-0000 | 615 W 62ND ST | Owned by City - | RS-3 | 16 ENGLEWOOD | Partially Verified - | - |
| 20-16-318-083-0000 | 6125 S HALSTED ST | Owned by City - | B2-2 | 16 ENGLEWOOD | Partially Verified - | - |
| 20-17-423-053-0000 | 806 W 63RD ST | Owned by City - | PD 1227 | 16 ENGLEWOOD | Partially Verified - | - |
| 20-16-318-019-0000 | 725 W 61ST PL | Owned by City - | RS-3 | 16 ENGLEWOOD | Partially Verified - | - |
| 20-16-315-005-0000 | 641 W 61ST ST | Owned by City - | RS-3 | 16 ENGLEWOOD | Partially Verified - | - |
| 20-16-315-040-0000 20-17-415-038-0000 | 601 W 61ST ST | Owned by City - | RS-3 | 16 ENGLEWOOD | Partially Verified - | 2/47/4070 |
| | 6056 S HALSTED ST | Owned by City - | B2-2 | 16 ENGLEWOOD | Verified | 2/17/1970 - |
| 20-18-300-005-0000 20-17-203-024-0000 | 5927 S WESTERN AVE | Owned by City - Owned by City - | M2-2 | 16 CHICAGO LAWN | Verified | 5/28/1998 - 1/31/2013 - |
| | 5526 S MORGAN ST | , , | RS-3 C1-2 | 16 ENGLEWOOD | Verified | |
| 20-17-424-038-0000 | 1138 W 63RD ST 2148 W 51ST PL | Owned by City - | | 16 ENGLEWOOD | Verified | 6/2/2000 - |
| 20-07-302-024-0000 20-17-128-007-0000 | 5845 S LOOMIS BLVD | Owned by City - Owned by City - | RS-3 M1-1 | 16 NEW CITY 16 WEST ENGLEWOOD | Unverified - Unverified - | - |
| 20-17-128-007-0000 | 6206 S LAFLIN ST | Owned by City - | RS-3 | 16 WEST ENGLEWOOD | Unverified - | |
| 20-17-326-039-0000 | 1500 W 63RD ST | Owned by City - | B3-2 | 16 WEST ENGLEWOOD | Unverified - | - |
| 20-17-320-033-0000 | 5520 S MAY ST | Owned by City - | RS-3 | 16 ENGLEWOOD | Unverified - | - |
| 20-17-332-031-0000 | 1218 W 63RD ST | Owned by City - | C1-2 | 16 WEST ENGLEWOOD | Unverified - | |
| 20-17-400-004-0000 | 1149 W 59TH ST | Owned by City - | B3-1 | 16 ENGLEWOOD | Unverified - | |
| 20-18-400-028-0000 | 5916 S WINCHESTER AVE | Owned by City - | RS-3 | 16 WEST ENGLEWOOD | Unverified - | |
| 20-17-116-004-0000 | 5715 S ASHLAND AVE | Owned by City - | PD 1142 | 16 WEST ENGLEWOOD | Unverified - | |
| 20-17-116-010-0000 | 5733 S ASHLAND AVE | Owned by City - | PD 1142 | 16 WEST ENGLEWOOD | Unverified - | _ |
| 20-17-313-010-0000 | 6057 S ADA ST | Owned by City - | RS-3 | 16 WEST ENGLEWOOD | Unverified - | _ |
| 20-17-315-042-0000 | 6054 S RACINE AVE | Owned by City - | B1-1 | 16 WEST ENGLEWOOD | Unverified - | - |
| 20-18-214-017-0000 | 5643 S PAULINA ST | Owned by City - | RS-3 | 16 WEST ENGLEWOOD | Unverified - | _ |
| 20-17-401-003-0000 | 1119 W 59TH ST | Owned by City - | B3-1 | 16 ENGLEWOOD | Unverified - | - |
| 20-17-402-027-0000 | 5957 S ABERDEEN ST | Owned by City - | RS-3 | 16 ENGLEWOOD | Unverified - | _ |
| 20-17-403-006-0000 | 1007 W 59TH ST | Owned by City - | B3-1 | 16 ENGLEWOOD | Unverified - | _ |
| 20-17-116-026-0000 | 5716 S JUSTINE ST | Owned by City - | RS-3 | 16 WEST ENGLEWOOD | Unverified - | _ |
| 20-07-419-002-0000 | 5303 S HONORE ST | Owned by City - | RS-3 | 16 NEW CITY | Unverified - | _ |
| 20-08-308-004-0000 | 5207 S ASHLAND AVE | Owned by City - | C1-2 | 16 NEW CITY | Unverified - | - |
| 20-17-208-001-0000 | 5601 S RACINE AVE | Owned by City - | B3-2 | 16 ENGLEWOOD | Unverified - | |
| 20-17-208-022-0000 | 5653 S RACINE AVE | Owned by City - | RS-3 | 16 ENGLEWOOD | Unverified - | |
| 20-17-211-034-0000 | 5628 S MORGAN ST | Owned by City - | RS-3 | 16 ENGLEWOOD | Unverified - | - |
| 20-17-213-015-0000 | 5645 S SANGAMON ST | Owned by City - | RS-3 | 16 ENGLEWOOD | Unverified - | - |
| 20-08-301-007-0000 | 1511 W 51ST ST | Owned by City - | B3-2 | 16 NEW CITY | Unverified - | - |
| 20-19-313-007-0000 | 6815 S BELL AVE | Owned by City - | M1-1 | 16 CHICAGO LAWN | Unverified - | - |
| 20-19-316-015-0000 | 2021 W 68TH ST | Owned by City - | RS-2 | 16 WEST ENGLEWOOD | Unverified - | - |
| 20-19-400-032-0000 | 6724 S WINCHESTER AVE | Owned by City - | RS-3 | 16 WEST ENGLEWOOD | Unverified - | - |
| 20-19-400-034-0000 | 6730 S WINCHESTER AVE | Owned by City - | RS-3 | 16 WEST ENGLEWOOD | Unverified - | - |
| 20-19-401-006-0000 | 1909 W MARQUETTE RD | Owned by City - | RS-3 | 16 WEST ENGLEWOOD | Unverified - | - |
| 20-19-401-047-0000 | 1913 W MARQUETTE RD | Owned by City - | RS-3 | 16 WEST ENGLEWOOD | Unverified - | - |
| 20-20-401-029-0000 | 6715 S ABERDEEN ST | Owned by City - | RS-3 | 16 ENGLEWOOD | Unverified - | = |
| 20-20-102-013-0000 | 6321 S LAFLIN ST | Owned by City - | RS-3 | 16 WEST ENGLEWOOD | Unverified - | = |
| 20-20-105-001-0000 | 1323 W 63RD ST | Owned by City - | C1-2 | 16 WEST ENGLEWOOD | Unverified - | - |
| 20-20-105-004-0000 | 1315 W 63RD ST | Owned by City - | C1-2 | 16 WEST ENGLEWOOD | Unverified - | - |
| 20-20-105-030-0000 | 1301 W 63RD ST | Owned by City - | C1-2 | 16 WEST ENGLEWOOD | Unverified - | - |
| 20-20-211-001-0000 | 6401 S CARPENTER ST | Owned by City - | RS-3 | 16 ENGLEWOOD | Unverified - | = |
| 20-20-217-016-0000 | 6537 S MAY ST 6601 S ASHLAND AVE | Owned by City - | RS-3 | 16 ENGLEWOOD 16 WEST ENGLEWOOD | Unverified - Unverified - | - |
| 20-20-116-001-0000 20-20-116-006-0000 | 6627 S ASHLAND AVE | Owned by City - | B3-2 B3-2 | 16 WEST ENGLEWOOD | Unverified - | - |
| | | Owned by City - Owned by City - | RS-3 | | | - |
| 20-19-112-029-0000 20-20-302-033-0000 | 6416 S HOYNE AVE 6726 S BISHOP ST | | RS-3 RS-3 | 16 WEST ENGLEWOOD 16 WEST ENGLEWOOD | Unverified - Unverified - | - |
| 20-20-302-033-0000 | 1053 W 63RD ST | Owned by City - Owned by City - | RS-3 C1-2 | 16 ENGLEWOOD | Unverified - | - |
| 20-20-202-003-0000 | 5610 S ADA ST | Owned by City - | RS-3 | 16 WEST ENGLEWOOD | Verified - | 9/30/2015 - |
| 20-07-408-010-0000 | 5223 S DAMEN AVE | Owned by City - | RS-3 | 16 NEW CITY | Unverified - | 3/30/2013 - |
| 20-17-406-035-0000 | 5930 S GREEN ST | Owned by City - | RS-3 | 16 ENGLEWOOD | Unverified - | - |
| | | | | | | - |
| 20-16-308-033-0000 20-07-415-037-0000 | 6044 S UNION AVE 5238 S ASHLAND AVE | Owned by City - Owned by City - | RS-3 C1-2 | 16 ENGLEWOOD 16 NEW CITY | Unverified - Unverified - | - |
| 20-07-416-014-0000 | 5337 S DAMEN AVE | Owned by City - | C1-2 RS-3 | 16 NEW CITY | Unverified - | - |
| 20-07-416-014-0000 | 5326 S WINCHESTER AVE | Owned by City - | RS-3 | 16 NEW CITY | Unverified - | - |
| 20-07-410-032-0000 | 5137 S PAULINA ST | Owned by City - | RS-3 | 16 NEW CITY | Unverified - | - |
| 20-17-424-039-0000 | 1134 W 63RD ST | Owned by City - | C1-2 | 16 ENGLEWOOD | Verified | 9/27/1991 - |
| 20-17-415-035-0000 | 6039 S GREEN ST | Owned by City - | RS-3 | 16 ENGLEWOOD | Unverified - | -, -, -, - |
| 20-17-407-024-0000 | 5918 S HALSTED ST | Owned by City - | B2-2 | 16 ENGLEWOOD | Unverified - | = |
| 20-17-423-071-0000 | 807 W 61ST ST | Owned by City - | B2-2 | 16 ENGLEWOOD | Unverified - | = |
| 20-17-410-008-0000 | 6027 S ABERDEEN ST | Owned by City - | RS-3 | 16 ENGLEWOOD | Partially Verified - | - |
| 20-17-431-004-0000 | 6221 S GREEN ST | Owned by City - | C1-3 | 16 ENGLEWOOD | Unverified - | = |
| 20-17-406-005-0000 | 5911 S PEORIA ST | Owned by City - | RS-3 | 16 ENGLEWOOD | Unverified - | = |
| 20-16-307-025-0000 | 722 W 60TH PL | Owned by City - | RS-3 | 16 ENGLEWOOD | Unverified - | - |
| 20-16-300-040-0000 | 740 W 60TH ST | Owned by City - | B2-2 | 16 ENGLEWOOD | Unverified - | - |
| 20-16-300-014-0000 | 5937 S HALSTED ST | Owned by City - | B2-2 | 16 ENGLEWOOD | Unverified - | - |
| | | | RS-3 | 16 ENGLEWOOD | Unverified - | _ |
| 20-17-405-035-0000 | 5930 S PEORIA ST | Owned by City - | 173-3 | 10 LINGLEWOOD | Olivernicu | |
| 20-17-405-035-0000 20-19-406-014-0000 | 5930 S PEORIA ST 6727 S PAULINA ST | Owned by City - Owned by City - | RS-3 | 16 WEST ENGLEWOOD | Unverified - | - |
| | | | | | | - - |
| 20-19-406-014-0000 | 6727 S PAULINA ST | Owned by City - | RS-3 | 16 WEST ENGLEWOOD | Unverified - | - - - |

| 20-17-423-043-0000 | 6120 S HALSTED ST | Owned by City - | B2-2 | 16 ENGLEWOOD | Unverified | - |
|--------------------|-----------------------|-----------------|---------|-------------------|--------------------|---------------|
| 20-17-423-042-0000 | 6118 S HALSTED ST | Owned by City - | B2-2 | 16 ENGLEWOOD | Unverified | |
| 20-16-315-102-0000 | 6117 S HALSTED ST | Owned by City - | B2-2 | 16 ENGLEWOOD | Unverified | |
| 20-16-315-089-0000 | 751 W 61ST ST | Owned by City - | B2-2 | 16 ENGLEWOOD | Unverified | _ |
| 20-07-308-038-0000 | 2019 W 52ND ST | Owned by City - | RS-3 | 16 NEW CITY | Unverified | _ |
| 20-17-218-038-0000 | 5736 S CARPENTER ST | Owned by City - | RS-3 | 16 ENGLEWOOD | Verified | 8/17/1992 - |
| 20-17-408-011-0000 | | | B1-1 | 16 ENGLEWOOD | Verified | |
| | 6029 S RACINE AVE | | | | | 5/19/2006 - |
| 20-17-430-005-0000 | 6204 S GREEN ST | Owned by City Y | C1-3 | 16 ENGLEWOOD | Unverified | - |
| 20-16-318-012-0000 | 725 W 61ST PL | Owned by City - | RS-3 | 16 ENGLEWOOD | Partially Verified | - |
| 20-16-318-021-0000 | 725 W 61ST PL | Owned by City - | RS-3 | 16 ENGLEWOOD | Partially Verified | - |
| 20-16-308-001-0000 | 6031 S HALSTED ST | Owned by City - | B2-2 | 16 ENGLEWOOD | Partially Verified | - |
| 20-16-300-007-0000 | 5915 S HALSTED ST | Owned by City - | B2-2 | 16 ENGLEWOOD | Partially Verified | - |
| 20-17-116-035-0000 | 5738 S JUSTINE ST | Owned by City - | RS-3 | 16 WEST ENGLEWOOD | Verified | 3/17/1988 - |
| 20-20-408-009-0000 | 6821 S RACINE AVE | Owned by City - | RS-3 | 16 ENGLEWOOD | Verified | 10/22/1979 - |
| 20-17-128-006-0000 | 5831 S LOOMIS BLVD | Owned by City - | M1-1 | 16 WEST ENGLEWOOD | Unverified | - |
| 20-17-128-012-0000 | 1350 W 59TH ST | Owned by City - | M1-1 | 16 WEST ENGLEWOOD | Unverified | |
| | | | | | Unverified | |
| 20-17-229-006-0000 | 5819 S SANGAMON ST | Owned by City - | RS-3 | 16 ENGLEWOOD | | - |
| 20-17-231-006-0000 | 5841 S GREEN ST | Owned by City - | M1-1 | 16 ENGLEWOOD | Unverified | - |
| 20-18-222-001-0000 | 5701 S PAULINA ST | Owned by City - | RS-3 | 16 WEST ENGLEWOOD | Unverified | - |
| 20-17-304-023-0000 | 5947 S LOOMIS BLVD | Owned by City - | RS-3 | 16 WEST ENGLEWOOD | Unverified | - |
| 20-17-321-034-0000 | 6120 S THROOP ST | Owned by City - | RS-3 | 16 WEST ENGLEWOOD | Unverified | - |
| 20-17-108-020-0000 | 5651 S ASHLAND AVE | Owned by City - | B3-2 | 16 WEST ENGLEWOOD | Unverified | - |
| 20-17-305-005-0000 | 1315 W 59TH ST | Owned by City - | C1-1 | 16 WEST ENGLEWOOD | Unverified | _ |
| 20-17-307-038-0000 | 5944 S RACINE AVE | Owned by City - | C1-1 | 16 WEST ENGLEWOOD | Unverified | _ |
| 20-17-311-006-0000 | 6002 S BISHOP ST | Owned by City - | RS-3 | 16 WEST ENGLEWOOD | Unverified | |
| | | | RS-3 | | | |
| 20-17-426-001-0000 | 6201 S ABERDEEN ST | Owned by City - | | 16 ENGLEWOOD | Unverified | - |
| 20-17-426-015-0000 | 6239 S ABERDEEN ST | Owned by City - | RS-3 | 16 ENGLEWOOD | Unverified | - |
| 20-17-330-003-0000 | 6205 S ADA ST | Owned by City - | RT-4 | 16 WEST ENGLEWOOD | Unverified | - |
| 20-17-115-043-0000 | 5648 S RACINE AVE | Owned by City - | B1-1 | 16 WEST ENGLEWOOD | Unverified | |
| 20-17-401-010-0000 | 1105 W 59TH ST | Owned by City - | B3-1 | 16 ENGLEWOOD | Unverified | |
| 20-07-418-005-0000 | 5313 S WOLCOTT AVE | Owned by City - | RS-3 | 16 NEW CITY | Unverified | |
| 20-07-410-033-0000 | 5228 S HONORE ST | Owned by City - | RS-3 | 16 NEW CITY | Unverified | - |
| 20-17-212-007-0000 | 5619 S MORGAN ST | Owned by City - | RS-3 | 16 ENGLEWOOD | Unverified | _ |
| 20-20-102-039-0000 | 6344 S BISHOP ST | Owned by City - | RS-3 | 16 WEST ENGLEWOOD | Unverified | _ |
| | 1319 W 63RD ST | | | 16 WEST ENGLEWOOD | | - |
| 20-20-105-003-0000 | | Owned by City - | C1-2 | | Unverified | - |
| 20-20-210-018-0000 | 6453 S ABERDEEN ST | Owned by City - | RS-3 | 16 ENGLEWOOD | Unverified | - |
| 20-20-211-024-0000 | 6400 S MORGAN ST | Owned by City - | RS-3 | 16 ENGLEWOOD | Unverified | - |
| 20-20-107-003-0000 | 1221 W 63RD ST | Owned by City - | C1-2 | 16 WEST ENGLEWOOD | Unverified | - |
| 20-20-114-028-0000 | 6510 S BISHOP ST | Owned by City - | RS-3 | 16 WEST ENGLEWOOD | Unverified | |
| 20-20-116-002-0000 | 6609 S ASHLAND AVE | Owned by City - | B3-2 | 16 WEST ENGLEWOOD | Unverified | _ |
| 20-19-106-023-0000 | 6345 S HOYNE AVE | Owned by City - | RS-3 | 16 WEST ENGLEWOOD | Unverified | |
| 20-20-301-024-0000 | 6747 S JUSTINE ST | Owned by City - | RS-3 | 16 WEST ENGLEWOOD | Unverified | |
| 20-20-302-015-0000 | | | RS-3 | 16 WEST ENGLEWOOD | Unverified | |
| | 6725 S LAFLIN ST | Owned by City - | | | | |
| 20-20-101-031-0000 | 6324 S LAFLIN ST | Owned by City - | RS-3 | 16 WEST ENGLEWOOD | Unverified | - |
| 20-07-402-007-0000 | 1841 W 51ST ST | Owned by City - | B3-1 | 16 NEW CITY | Unverified | - |
| 20-07-415-024-0000 | 5200 S ASHLAND AVE | Owned by City - | C1-2 | 16 NEW CITY | Unverified | - |
| 20-07-405-008-0000 | 5125 S HERMITAGE AVE | Owned by City - | RS-3 | 16 NEW CITY | Unverified | - |
| 20-17-423-064-0000 | 807 W 61ST ST | Owned by City - | B2-2 | 16 ENGLEWOOD | Unverified | |
| 20-17-431-005-0000 | 6223 S GREEN ST | Owned by City - | C1-3 | 16 ENGLEWOOD | Unverified | |
| 20-17-431-003-0000 | 6219 S GREEN ST | Owned by City - | C1-3 | 16 ENGLEWOOD | Unverified | _ |
| 20-17-406-051-0000 | 853 W 59TH ST | Owned by City - | C1-1 | 16 ENGLEWOOD | Verified | 1/27/2000 - |
| 20-16-300-003-0000 | 5905 S HALSTED ST | Owned by City - | B2-2 | 16 ENGLEWOOD | Unverified | -,, |
| 20-16-307-003-0000 | 6015 S HALSTED ST | Owned by City - | B2-2 | 16 ENGLEWOOD | Unverified | |
| | | | | | | |
| 20-17-412-006-0000 | 6013 S MORGAN ST | Owned by city | RS-3 | 16 ENGLEWOOD | Unverified | - |
| 20-17-404-021-0000 | 5947 S MORGAN ST | Owned by City - | RS-3 | 16 ENGLEWOOD | Unverified | |
| 20-16-300-039-0000 | 740 W 60TH ST | Owned by City - | B2-2 | 16 ENGLEWOOD | Verified | 12/11/1986 - |
| 20-16-300-019-0000 | 5951 S HALSTED ST | Owned by City - | B2-2 | 16 ENGLEWOOD | Unverified | - |
| 20-16-300-015-0000 | 5941 S HALSTED ST | Owned by City - | B2-2 | 16 ENGLEWOOD | Unverified | - |
| 20-17-421-043-0000 | 6122 S PEORIA ST | Owned by City - | PD 74 | 16 ENGLEWOOD | Unverified | - |
| 20-16-315-106-0000 | 6125 S HALSTED ST | Owned by City - | B2-2 | 16 ENGLEWOOD | Unverified | - |
| 20-16-315-100-0000 | 751 W 61ST ST | Owned by City - | B2-2 | 16 ENGLEWOOD | Unverified | |
| 20-16-315-088-0000 | 751 W 61ST ST | Owned by City - | B2-2 | 16 ENGLEWOOD | Unverified | - |
| 20-16-315-092-0000 | 751 W 61ST ST | Owned by City - | B2-2 | 16 ENGLEWOOD | Unverified | _ |
| 20-17-423-074-0000 | 807 W 61ST ST | Owned by City - | B2-2 | 16 ENGLEWOOD | Unverified | |
| | | | B2-2 | | | |
| 20-16-315-091-0000 | 751 W 61ST ST | Owned by City - | | 16 ENGLEWOOD | Unverified | |
| 20-17-101-014-0000 | 5531 S JUSTINE ST | Owned by City - | RS-3 | 16 WEST ENGLEWOOD | Verified | 10/3/1995 - |
| 20-17-423-056-0000 | 806 W 63RD ST | Owned by City - | PD 1227 | 16 ENGLEWOOD | Verified | 1/30/2008 - |
| 20-17-423-068-0000 | 807 W 61ST ST | Owned by City - | B2-2 | 16 ENGLEWOOD | Partially Verified | 1/18/2005 - |
| 20-17-401-011-0000 | 1101 W 59TH ST | Owned by City - | B3-1 | 16 ENGLEWOOD | Verified | 2/13/2002 - |
| 20-17-414-011-0000 | 6023 S PEORIA ST | Owned by City - | RS-3 | 16 ENGLEWOOD | Partially Verified | - |
| 20-17-414-004-0000 | 6009 S PEORIA ST | Owned by City - | RS-3 | 16 ENGLEWOOD | Partially Verified | |
| 20-17-405-046-0000 | 5958 S PEORIA ST | Owned by City - | RS-3 | 16 ENGLEWOOD | Partially Verified | |
| 20-17-406-046-0000 | 5950 S GREEN ST | Owned by City - | RS-3 | 16 ENGLEWOOD | Partially Verified | |
| 20-16-300-041-0000 | 736 W 60TH ST | Owned by City - | B2-2 | 16 ENGLEWOOD | Partially Verified | _ |
| 20-17-423-012-0000 | 6135 S GREEN ST | | C1-2 | 16 ENGLEWOOD | Partially Verified | _ |
| | | | | | | - |
| 20-16-318-009-0000 | 725 W 61ST PL | Owned by City - | RS-3 | 16 ENGLEWOOD | Partially Verified | - |
| 20-16-318-014-0000 | 725 W 61ST PL | Owned by City - | RS-3 | 16 ENGLEWOOD | Partially Verified | - |
| 20-16-318-017-0000 | 725 W 61ST PL | Owned by City - | RS-3 | 16 ENGLEWOOD | Partially Verified | - |
| 20-17-423-052-0000 | 806 W 63RD ST | Owned by City - | PD 1227 | 16 ENGLEWOOD | Partially Verified | |
| 20-16-318-018-0000 | 725 W 61ST PL | Owned by City - | RS-3 | 16 ENGLEWOOD | Partially Verified | |
| 20-17-423-047-0000 | 6128 S HALSTED ST | Owned by City - | B2-2 | 16 ENGLEWOOD | Partially Verified | _ |
| 20-16-315-067-0000 | 626 W 61ST PL | Owned by City - | RS-3 | 16 ENGLEWOOD | Partially Verified | _ |
| 20-07-305-011-0000 | 5160 S HOYNE AVE | | RS-3 | 16 NEW CITY | Verified | 7/25/2007 - |
| | | | | | | - //25/2007 - |
| 20-16-309-029-0000 | 640 W 61ST ST | Owned by City - | RS-3 | 16 ENGLEWOOD | Partially Verified | |
| 20-17-101-017-0000 | 5537 S JUSTINE ST | Owned by City - | RS-3 | 16 WEST ENGLEWOOD | Verified | 3/2/2006 - |
| 20-17-417-036-0000 | 6150 S ABERDEEN ST | Owned by City - | RS-3 | 16 ENGLEWOOD | Verified | 7/23/1980 - |
| 20-18-215-029-0000 | 5618 S ASHLAND AVE | Owned by City - | B3-2 | 16 WEST ENGLEWOOD | Unverified | - |
| 20-17-128-009-0000 | 5944 S ADA ST | Owned by City - | RS-3 | 16 WEST ENGLEWOOD | Unverified | |
| 20-17-230-030-0000 | 840 W 59TH ST | Owned by City - | C1-1 | 16 ENGLEWOOD | Unverified | |
| 20-17-417-039-0000 | 6158 S ABERDEEN ST | Owned by City - | RS-3 | 16 ENGLEWOOD | Unverified | |
| 20-17-305-002-0000 | 1321 W 59TH ST | Owned by City - | C1-1 | 16 WEST ENGLEWOOD | Unverified | _ |
| 20-17-100-004-0000 | 5517 S ASHLAND AVE | Owned by City - | B3-2 | 16 WEST ENGLEWOOD | Unverified | = = |
| 20-17-325-022-0000 | 6216 S JUSTINE ST | Owned by City - | RS-3 | 16 WEST ENGLEWOOD | Unverified | _ |
| 20-17-325-022-0000 | 1317 W 59TH ST | Owned by City - | C1-1 | 16 WEST ENGLEWOOD | Unverified | _ |
| | | | RS-3 | | | - |
| 20-17-305-022-0000 | 5941 S ADA ST | Owned by City - | | 16 WEST ENGLEWOOD | Unverified | - |
| 20-17-426-013-0000 | 6235 S ABERDEEN ST | Owned by City - | RS-3 | 16 ENGLEWOOD | Unverified | - |
| 20-17-116-005-0000 | 5717 S ASHLAND AVE | Owned by City - | PD 1142 | 16 WEST ENGLEWOOD | Unverified | - |
| 20-17-116-006-0000 | 5719 S ASHLAND AVE | Owned by City - | PD 1142 | 16 WEST ENGLEWOOD | Unverified | - |
| 20-17-401-002-0000 | 1121 W 59TH ST | Owned by City - | B3-1 | 16 ENGLEWOOD | Unverified | |
| 20-17-403-007-0000 | 1005 W 59TH ST | Owned by City - | B3-1 | 16 ENGLEWOOD | Unverified | |
| | | | | | | |
| 20-07-409-016-0000 | 5239 S WINCHESTER AVE | Owned by City - | RS-3 | 16 NEW CITY | Unverified | |

| 20-07-410-035-0000 | | | | | | |
|--------------------------------------------------------------------------------------------------------------------------------------------------------------------------------------------------------------------------------------------------------------------------------------------------------------------------------------------------------------------------------------------------------------------------------------------------------------------------------------------------------------------------------------------------------------------------------------------------------------------------------------------------------------------------------------------------------------------------------------------------------------------------------------------------------------------------------------------------------------------------------------------------------------------------------------------------------------------------------------------------------------------------------------------------------------------------------------------------------------------------------------------------------------------------------------------------------------------------------------------------------------------------------------------------------------------------------------------------------------------------------------------------------------------------------------------------------------------------------------------------------------------------------------------------------------------------------------------------------------------------------------------------------------------------------------------------------------------------------------------------------------------------------------------------------------------------------------------------------------------------------------------------------------------------------------------------------------------------------------------------------------------------------------------------------------------------------------------------------------------------------|--------------------------------------------------------------------------------------------------------------------------------------------------------------------------------------------------------------------------------------------------------------------------------------------------------------------------------------------------------------------------------------------------------------------------------------------------------------------------------------------------------------------------------------------------------------------------------------------------------------------------------------------------------------------------------------------------------------------------------------------------------------------------------------------------------------------------------------------------------------------------------------------------------------------------------------------------------------------------------------------------------------------------------------------------------------------------------------------------------------------------------------------------------------------------------------------------------------------------------------------------------------------------------------------------------------------------------------------------------------------------------------------------------------------------------------------------------------------------------------------------------------------------------------------------------------------------------------------------------------------------------------------------------------------------------------------------------------------------------------------------------------------------------------------------------------------------------------------------------------------------------------------------------------------------------------------------------------------------------------------------------------------------------------------------------------------------------------------------------------------------------|---------------------------------------------------------------------------------------------------------------------------------------------------------------------------------------------------------------------------------------------------------------------------------------------------------------------------------------------------------------------------------------------------------------------------------------------------------------------------------------------------------------------------------------------------------------------------------------------------------------------------------------------------------------------------------------------------------------------------------------------------------------------------------------------------------------------------------------------------------------------------------------------------------------------------------------------------------------------------------------------------------------------------------------------------------------------------------------------------------------------------------------------------------------------------------------------------------------------------------------------------------------------------------------------------------------------------|--------------------------------------------------------------------------------------------------------------------------------------------------------------------------|--------------------------------------------------------------------------------------------------------------------------------------------------------------------------------------------------------------------------------------------------------------------------------------------------------------------------------------------------------------------------------------------------------------------------------------------------------------------------------------------------------------------------------------------------------------------------------------------------------------------------------------------------------------------------------------------------------------------------------------------------------------------------------------------------------------------------------------------------------------------------------------------------------------------------------------------------------------------------------------------------------------------------------------------------------------------------------------------------------------------------------------------------------------------------------------------------------------------------------------------------------------------------------------------------------------------------------------------------------------------------------------------------------------------------------------------------------------------------------------------------------------------------------------------------------------------------------------------------------------------------------------------------------------------------------------------------------------------------------------------------------------------------------------------------------------------------------------------------------------------------------------------------------------------------------------------------------------------------------------------------------------------------------------------------------------------------------------------------------------------------------|------------------------------------------------------------------------------------------------------------------------------------------------------------------------------------------------------------------------------------------------------------------------------------------------------------------------------------------------------------------------------------------------------------------------------------------------------------------------------------------------------------------------------------------------------------------------------------------------------------------------------------------------------------------------------------------------------------------------------------------------------------------------------------------------------------------------------------------------------------------------------------------------------|-----------------------------------------|
| | 5232 S HONORE ST | Owned by City - | RS-3 | 16 NEW CITY | Unverified | - |
| 20-19-112-040-0000 | 6442 S HOYNE AVE | Owned by City - | RS-3 | 16 WEST ENGLEWOOD | Verified | 8/31/2017 - |
| 20-07-303-036-0000 | 5124 S DAMEN AVE | Owned by City - | B3-1 | 16 NEW CITY | Verified | 6/14/2004 - |
| 20-08-308-005-0000 20-17-226-039-0000 | 5209 S ASHLAND AVE 1038 W 59TH ST | Owned by City - Owned by City - | C1-2 B3-1 | 16 NEW CITY 16 ENGLEWOOD | Unverified Unverified | Ī |
| 19-13-225-035-0000 | 2512 W 59TH ST | Owned by City - | B3-1 | 16 GAGE PARK | Verified | 6/24/2008 - |
| 20-17-212-017-0000 | 5645 S MORGAN ST | Owned by City - | RS-3 | 16 ENGLEWOOD | Unverified | |
| 20-08-301-010-0000 | 1503 W 51ST ST | Owned by City - | B3-2 | 16 NEW CITY | Unverified | |
| 20-19-313-016-0000 | 2216 W 69TH ST | Owned by City - | M1-1 | 16 CHICAGO LAWN | Unverified | |
| 20-19-404-025-0000 | 6740 S HERMITAGE AVE | Owned by City - | RS-3 | 16 WEST ENGLEWOOD | Unverified | |
| 20-20-400-008-0000 | 6717 S RACINE AVE | Owned by City - | RS-3 | 16 ENGLEWOOD | Unverified | |
| 20-20-105-002-0000 | 1321 W 63RD ST | Owned by City - | C1-2 | 16 WEST ENGLEWOOD | Unverified | |
| 20-20-308-034-0000 | 1552 W 69TH ST | Owned by City - | B3-1 | 16 WEST ENGLEWOOD | Unverified | |
| 20-20-309-013-0000 | 6831 S JUSTINE ST | Owned by City - | RS-3 | 16 WEST ENGLEWOOD | Unverified | |
| 20-20-108-013-0000 | 6435 S ASHLAND AVE | Owned by City - Owned by City - | C1-2 RS-3 | 16 WEST ENGLEWOOD | Unverified | - |
| 20-20-409-032-0000 20-20-410-039-0000 | 6826 S ABERDEEN ST 1040 W 69TH ST | Owned by City - Owned by City - | RS-3 | 16 ENGLEWOOD 16 ENGLEWOOD | Unverified Unverified | - |
| 20-20-410-035-0000 | 6502 S LAFLIN ST | Owned by City - | RS-3 | 16 WEST ENGLEWOOD | Unverified | |
| 20-19-112-026-0000 | 6408 S HOYNE AVE | Owned by City - | RS-3 | 16 WEST ENGLEWOOD | Unverified | |
| 20-17-407-020-0000 | 5900 S HALSTED ST | Owned by City - | B2-2 | 16 ENGLEWOOD | Unverified | _ |
| 20-17-407-027-0000 | 5938 S HALSTED ST | Owned by City - | B2-2 | 16 ENGLEWOOD | Verified | 9/27/1990 - |
| 20-17-423-072-0000 | 807 W 61ST ST | Owned by City - | B2-2 | 16 ENGLEWOOD | Unverified | |
| 20-16-300-030-0000 | 5924 S EMERALD AVE | Owned by City - | RS-3 | 16 ENGLEWOOD | Unverified | |
| 20-16-300-002-0000 | 5903 S HALSTED ST | Owned by City - | B2-2 | 16 ENGLEWOOD | Unverified | |
| 20-16-300-001-0000 | 5901 S HALSTED ST | Owned by City - | B2-2 | 16 ENGLEWOOD | Verified | 5/2/2005 - |
| 20-16-300-005-0000 | 5911 S HALSTED ST | Owned by City - | B2-2 | 16 ENGLEWOOD | Unverified | |
| 20-17-404-022-0000 | 5951 S MORGAN ST | Owned by City - | RS-3 | 16 ENGLEWOOD | Unverified | - |
| 20-17-407-030-0000 | 5944 S HALSTED ST | Owned by City - | B2-2 | 16 ENGLEWOOD | Unverified | |
| 20-16-300-010-0000 20-20-214-024-0000 | 5925 S HALSTED ST 6428 S GREEN ST | Owned by City - Owned by City - | B2-2 RT-4 | 16 ENGLEWOOD 16 ENGLEWOOD | Verified Unverified | 6/7/2005 - |
| 20-16-318-085-0000 | 6125 S HALSTED ST | Owned by City - | B2-2 | 16 ENGLEWOOD | Unverified | |
| 20-17-421-044-0000 | 6122 S PEORIA ST | Owned by City - | PD 74 | 16 ENGLEWOOD | Unverified | _ |
| 20-17-423-041-0000 | 6151 S HALSTED ST | Owned by City - | PD 560 | 16 ENGLEWOOD | Unverified | _ |
| 20-16-315-096-0000 | 6113 S HALSTED ST | Owned by City - | B2-2 | 16 ENGLEWOOD | Unverified | _ |
| 20-17-423-070-0000 | 807 W 61ST ST | Owned by City - | B2-2 | 16 ENGLEWOOD | Unverified | - |
| 20-17-423-075-0000 | 807 W 61ST ST | Owned by City - | B2-2 | 16 ENGLEWOOD | Unverified | |
| 20-16-315-034-0000 | 627 W 61ST ST | Owned by City - | RS-3 | 16 ENGLEWOOD | Unverified | |
| 20-16-309-024-0000 | 656 W 61ST ST | Owned by City - | RS-3 | 16 ENGLEWOOD | Unverified | |
| 20-17-415-009-0000 | 6035 S GREEN ST | Owned by City - | RS-3 | 16 ENGLEWOOD | Verified | 7/28/1999 - |
| 20-17-123-044-0000 | 5756 S RACINE AVE | Owned by City - | B1-1 | 16 WEST ENGLEWOOD | Verified | 6/26/2002 - |
| 20-17-226-037-0000 | 1044 W 59TH ST | Owned by City - | B3-1 | 16 ENGLEWOOD | Verified | 12/29/1999 - |
| 20-16-307-035-0000 | 714 W 60TH PL | Owned by City - | RS-3 B3-2 | 16 ENGLEWOOD | Partially Verified | |
| 20-17-208-006-0000 20-17-400-005-0000 | 5613 S RACINE AVE 1147 W 59TH ST | Owned by City - Owned by City - | B3-2 B3-1 | 16 ENGLEWOOD 16 ENGLEWOOD | Verified Verified | 5/13/2002 - 3/26/1991 - |
| 20-16-318-011-0000 | 725 W 61ST PL | Owned by City - | RS-3 | 16 ENGLEWOOD | | |
| 20-17-421-030-0000 | 6128 S PEORIA ST | Owned by City - | C1-2 | 16 ENGLEWOOD | Partially Verified | _ |
| 20-16-309-041-0000 | 612 W 61ST ST | Owned by City - | RS-3 | 16 ENGLEWOOD | Partially Verified | _ |
| 20-19-305-015-0000 | 2110 W 67TH PL | Owned by City - | RS-2 | 16 WEST ENGLEWOOD | Verified | 5/22/1995 - |
| 20-17-308-019-0000 | 6000 S JUSTINE ST | Owned by City - | RS-3 | 16 WEST ENGLEWOOD | Verified | 5/23/2001 - |
| 20-07-406-020-0000 | 5149 S PAULINA ST | Owned by City - | RS-3 | 16 NEW CITY | Verified | 12/6/2000 - |
| 20-17-222-004-0000 | 5715 S PEORIA ST | Owned by City - | RS-3 | 16 ENGLEWOOD | Unverified | |
| 20 10 105 020 0000 | 6344 S HOYNE AVE | | RS-3 | 16 WEST ENGLEWOOD | Verified | 1/1/1985 - |
| 20-19-105-039-0000 | | Owned by City - | | | | |
| 20-17-317-038-0000 | 1516 W 62ND ST | Owned by City - | RS-3 | 16 WEST ENGLEWOOD | Unverified | |
| 20-17-317-038-0000 20-17-320-047-0000 | 1516 W 62ND ST 6156 S ADA ST | Owned by City - Owned by City - | RS-3 RT-4 | 16 WEST ENGLEWOOD 16 WEST ENGLEWOOD | Unverified Unverified | |
| 20-17-317-038-0000 20-17-320-047-0000 20-17-123-045-0000 | 1516 W 62ND ST 6156 S ADA ST 5758 S RACINE AVE | Owned by City - Owned by City - Owned by City - | RS-3 RT-4 B1-1 | 16 WEST ENGLEWOOD 16 WEST ENGLEWOOD 16 WEST ENGLEWOOD | Unverified Unverified Unverified | - · · · · · · · · · · · · · · · · · · · |
| 20-17-317-038-0000 20-17-320-047-0000 20-17-123-045-0000 20-18-215-028-0000 | 1516 W 62ND ST 6156 S ADA ST 5758 S RACINE AVE 5616 S ASHLAND AVE | Owned by City - Owned by City - Owned by City - Owned by City - | RS-3 RT-4 B1-1 B3-2 | 16 WEST ENGLEWOOD 16 WEST ENGLEWOOD 16 WEST ENGLEWOOD 16 WEST ENGLEWOOD | Unverified Unverified Unverified Unverified | |
| 20-17-317-038-0000 20-17-320-047-0000 20-17-123-045-0000 20-18-215-028-0000 20-18-215-040-0000 | 1516 W 62ND ST 6156 S ADA ST 5758 S RACINE AVE 5616 S ASHLAND AVE 5650 S ASHLAND AVE | Owned by City - | RS-3 RT-4 B1-1 B3-2 B3-2 | 16 WEST ENGLEWOOD 16 WEST ENGLEWOOD 16 WEST ENGLEWOOD 16 WEST ENGLEWOOD 16 WEST ENGLEWOOD | Unverified Unverified Unverified Unverified Unverified | |
| 20-17-317-038-0000 20-17-320-047-0000 20-17-123-045-0000 20-18-215-028-0000 20-18-215-040-0000 20-18-215-042-0000 | 1516 W 62ND ST 6156 S ADA ST 5758 S RACINE AVE 5616 S ASHLAND AVE 5650 S ASHLAND AVE 5656 S ASHLAND AVE | Owned by City | RS-3 RT-4 B1-1 B3-2 B3-2 B3-2 | 16 WEST ENGLEWOOD 16 WEST ENGLEWOOD 16 WEST ENGLEWOOD 16 WEST ENGLEWOOD 16 WEST ENGLEWOOD 16 WEST ENGLEWOOD | Unverified Unverified Unverified Unverified Unverified Unverified | |
| 20-17-317-038-0000 20-17-320-047-0000 20-17-123-045-0000 20-18-215-028-0000 20-18-215-040-0000 | 1516 W 62ND ST 6156 S ADA ST 5758 S RACINE AVE 5616 S ASHLAND AVE 5650 S ASHLAND AVE | Owned by City | RS-3 RT-4 B1-1 B3-2 B3-2 | 16 WEST ENGLEWOOD 16 WEST ENGLEWOOD 16 WEST ENGLEWOOD 16 WEST ENGLEWOOD 16 WEST ENGLEWOOD | Unverified Unverified Unverified Unverified Unverified | |
| 20-17-317-038-0000 20-17-320-047-0000 20-17-123-045-0000 20-18-215-028-0000 20-18-215-040-0000 20-18-215-042-0000 20-17-128-005-0000 | 1516 W 62ND ST 6156 S ADA ST 5758 S RACINE AVE 5616 S ASHLAND AVE 5650 S ASHLAND AVE 5656 S ASHLAND AVE 5656 S ASHLAND AVE 5829 S LOOMIS BLVD | Owned by City | RS-3 RT-4 B1-1 B3-2 B3-2 B3-2 M1-1 | 16 WEST ENGLEWOOD | Unverified Unverified Unverified Unverified Unverified Unverified Unverified | |
| 20-17-317-038-0000 20-17-320-047-0000 20-17-123-045-0000 20-18-215-028-0000 20-18-215-040-0000 20-18-215-042-0000 20-17-128-005-0000 20-17-128-015-0000 | 1516 W 62ND ST 6156 S ADA ST 5758 S RACINE AVE 5616 S ASHLAND AVE 5650 S ASHLAND AVE 5656 S ASHLAND AVE 5829 S LOOMIS BLVD 1342 W 59TH ST | Owned by City | RS-3 RT-4 B1-1 B3-2 B3-2 B3-2 M1-1 M1-1 | 16 WEST ENGLEWOOD | Unverified Unverified Unverified Unverified Unverified Unverified Unverified Unverified Unverified | |
| 20-17-317-038-0000 20-17-320-047-0000 20-18-215-045-0000 20-18-215-028-0000 20-18-215-042-0000 20-18-215-042-0000 20-17-128-015-0000 20-17-128-015-0000 20-17-147-038-0000 | 1516 W 62ND ST 6156 S ADA ST 5758 S RACINE AVE 5616 S ASHLAND AVE 5650 S ASHLAND AVE 5656 S ASHLAND AVE 5829 S LOOMIS BLVD 1342 W 59TH ST 6154 S ABERDEEN ST 5900 S BISHOP ST 1325 W 59TH ST | Owned by City | RS-3 RT-4 B1-1 B3-2 B3-2 B3-2 M1-1 M1-1 RS-3 | 16 WEST ENGLEWOOD 16 ENGLEWOOD 16 ENGLEWOOD 16 ENGLEWOOD 16 WEST ENGLEWOOD 16 WEST ENGLEWOOD | Unverified | |
| 20-17-317-038-0000 20-17-320-047-0000 20-18-215-045-0000 20-18-215-042-0000 20-18-215-042-0000 20-17-128-005-0000 20-17-128-015-0000 20-17-302-003-0000 20-17-302-003-0000 20-17-302-003-0000 20-17-312-012-0000 | 1516 W 62ND ST 6156 S ADA ST 5788 S RACINE AVE 5616 S ASHLAND AVE 5650 S ASHLAND AVE 5656 S ASHLAND AVE 5829 S LOOMIS BLVD 1342 W 59TH ST 5900 S BISHOP ST 1325 W 59TH ST 5841 S ADA ST | Owned by City | RS-3 RT-4 B1-1 B3-2 B3-2 M1-1 M1-1 RS-3 C1-1 C1-1 M1-1 | 16 WEST ENGLEWOOD 16 ENGLEWOOD 16 WEST ENGLEWOOD 16 WEST ENGLEWOOD 16 WEST ENGLEWOOD | Unverified | |
| 20-17-317-038-0000 20-17-320-047-0000 20-17-320-045-0000 20-18-215-028-0000 20-18-215-040-0000 20-18-215-040-0000 20-17-128-005-0000 20-17-128-005-0000 20-17-320-003-0000 20-17-305-001-0000 20-17-305-001-0000 20-17-115-015-0000 | 1516 W 62ND ST 6156 S ADA ST 5788 S RACINE AVE 5616 S ASHLAND AVE 5650 S ASHLAND AVE 5650 S ASHLAND AVE 5650 S ASHLAND AVE 5829 S LOOMIS BLVD 1342 W 59TH ST 6154 S ABRENEEN ST 5900 S BISHOP ST 1325 W 59TH ST 5841 S ADA ST 5635 S ELIZABETH ST | Owned by City | RS-3 RT-4 B1-1 B3-2 B3-2 M1-1 M1-1 RS-3 C1-1 C1-1 M1-1 RS-3 | 16 WEST ENGLEWOOD | Unverified | |
| 20-17-317-038-0000 20-17-320-047-0000 20-17-320-045-0000 20-18-215-028-0000 20-18-215-040-0000 20-18-215-040-0000 20-17-128-005-0000 20-17-128-015-0000 20-17-305-001-0000 20-17-305-001-0000 20-17-305-001-0000 20-17-315-0000 20-17-330-0000 20-17-330-000000 | 1516 W 62ND ST 6156 S ADA ST 5788 S RACINE AVE 5616 S ASHLAND AVE 5650 S ASHLAND AVE 5656 S ASHLAND AVE 5829 S LOOMIS BLVD 1342 W 59TH ST 6154 S ABERDEEN ST 5900 S BISHOP ST 1325 W 59TH ST 5841 S ADA ST 635 S ELIZABETH ST 6209 S ADA ST | Owned by City | RS-3 RT-4 B1-1 B3-2 B3-2 M1-1 M1-1 RS-3 C1-1 C1-1 M1-1 RS-3 RT-4 | 16 WEST ENGLEWOOD 16 ENGLEWOOD 16 ENGLEWOOD 16 WEST ENGLEWOOD | Unverified | |
| 20-17-327-038-0000 20-17-320-047-0000 20-18-215-045-0000 20-18-215-042-0000 20-18-215-042-0000 20-17-128-005-0000 20-17-128-015-0000 20-17-302-003-0000 20-17-302-003-0000 20-17-315-015-0000 20-17-315-015-0000 20-17-315-015-0000 20-17-315-015-0000 20-17-315-005-0000 20-17-315-015-0000 20-17-315-015-0000 20-17-316-009-0000 | 1516 W 62ND ST 6156 S ADA ST 5788 S RACINE AVE 5616 S ASHLAND AVE 5650 S ASHLAND AVE 5650 S ASHLAND AVE 5829 S LOOMIS BLVD 1342 W 59TH ST 5900 S BISHOP ST 1325 W 59TH ST 5841 S ADA ST 5633 S ELIZABETH ST 6209 S ADA ST 5727 S ASHLAND AVE | Owned by City | RS-3 RT-4 B1-1 B3-2 B3-2 B3-2 M1-1 M1-1 RS-3 C1-1 C1-1 M1-1 RS-3 RT-4 PD 1142 | 16 WEST ENGLEWOOD | Unverified | |
| 20-17-317-038-0000 20-17-320-047-0000 20-17-320-045-0000 20-18-215-028-0000 20-18-215-040-0000 20-18-215-040-0000 20-17-128-005-0000 20-17-128-005-0000 20-17-320-0000 20-17-305-001-0000 20-17-305-001-0000 20-17-305-001-0000 20-17-310-0000 20-17-310-0000 20-17-116-015-0000 20-17-116-015-0000 20-17-116-015-0000 | 1516 W 62ND ST 6156 S ADA ST 5788 S RACINE AVE 5616 S ASHLAND AVE 5650 S ASHLAND AVE 5650 S ASHLAND AVE 5650 S ASHLAND AVE 5829 S LOOMIS BLVD 1342 W 59TH ST 5145 A SABERDEEN ST 5900 S BISHOP ST 1325 W 59TH ST 5841 S ADA ST 5635 S ELIZABETH ST 6209 S ADA ST 5727 S ASHLAND AVE | Owned by City | RS-3 RT-4 B1-1 B3-2 B3-2 M1-1 M1-1 RS-3 C1-1 C1-1 M1-1 RS-3 RT-4 PD 1142 | 16 WEST ENGLEWOOD | Unverified | |
| 20-17-327-038-0000 20-17-320-047-0000 20-18-215-045-0000 20-18-215-042-0000 20-18-215-042-0000 20-17-128-005-0000 20-17-128-015-0000 20-17-302-003-0000 20-17-302-003-0000 20-17-315-015-0000 20-17-315-015-0000 20-17-315-015-0000 20-17-315-015-0000 20-17-315-005-0000 20-17-315-015-0000 20-17-315-015-0000 20-17-316-009-0000 | 1516 W 62ND ST 6156 S ADA ST 5788 S RACINE AVE 5616 S ASHLAND AVE 5650 S ASHLAND AVE 5650 S ASHLAND AVE 5829 S LOOMIS BLVD 1342 W 59TH ST 5900 S BISHOP ST 1325 W 59TH ST 5841 S ADA ST 5633 S ELIZABETH ST 6209 S ADA ST 5727 S ASHLAND AVE | Owned by City | RS-3 RT-4 B1-1 B3-2 B3-2 B3-2 M1-1 M1-1 RS-3 C1-1 C1-1 M1-1 RS-3 RT-4 PD 1142 | 16 WEST ENGLEWOOD | Unverified | |
| 20-17-317-038-0000 20-17-320-047-0000 20-17-320-045-0000 20-18-215-045-0000 20-18-215-040-0000 20-18-215-040-0000 20-17-128-005-0000 20-17-128-005-0000 20-17-128-015-0000 20-17-305-001-0000 20-17-305-001-0000 20-17-305-001-0000 20-17-315-015-0000 20-17-316-009-0000 20-17-116-013-0000 20-17-116-013-0000 20-17-116-009-0000 20-17-116-009-0000 20-17-116-0000 | 1516 W 62ND ST 6156 S ADA ST 5788 S RACINE AVE 5616 S ASHLAND AVE 5650 S ASHLAND AVE 5656 S ASHLAND AVE 5829 S LOOMIS BLVD 1342 W 59TH ST 6154 S ABERDEEN ST 5900 S BISHOP ST 1325 W 59TH ST 5841 S ADA ST 5633 S ELIZABETH ST 6209 S ADA ST 5727 S ASHLAND AVE 6731 S ASHLAND AVE 6011 S ABERDEEN ST | Owned by City | RS-3 RT-4 B1-1 B3-2 B3-2 B3-2 M1-1 M1-1 RS-3 C1-1 C1-1 M1-1 RS-3 RT-4 PD 1142 PD 1142 RS-3 | 16 WEST ENGLEWOOD | Unverified | |
| 20-17-317-038-0000 20-17-320-047-0000 20-18-215-045-0000 20-18-215-042-0000 20-18-215-042-0000 20-17-128-005-0000 20-17-128-015-0000 20-17-128-015-0000 20-17-302-003-0000 20-17-302-003-0000 20-17-315-015-0000 20-17-116-015-0000 20-17-116-015-0000 20-17-116-019-0000 20-17-116-019-0000 20-17-116-019-0000 20-17-116-019-0000 20-17-315-001-0000 | 1516 W 62ND ST 6156 S ADA ST 5788 S RACINE AVE 5616 S ASHLAND AVE 5650 S ASHLAND AVE 5650 S ASHLAND AVE 5829 S LOOMIS BLVD 1342 W 59TH ST 5900 S BISHOP ST 1325 W 59TH ST 5841 S ADA ST 5635 S ELIZABETH ST 6209 S ADA ST 5727 S ASHLAND AVE 5731 S ASHLAND AVE | Owned by City | RS-3 RT-4 B1-1 B3-2 B3-2 M1-1 M1-1 RS-3 C1-1 C1-1 M1-1 RS-3 RT-4 PD 1142 PD 1142 RS-3 RS-3 | 16 WEST ENGLEWOOD 16 STENGLEWOOD 16 WEST ENGLEWOOD | Unverified | |
| 20-17-317-038-0000 20-17-320-047-0000 20-18-215-045-0000 20-18-215-042-0000 20-18-215-042-0000 20-17-128-005-0000 20-17-128-005-0000 20-17-138-005-0000 20-17-302-003-0000 20-17-302-003-0000 20-17-305-001-0000 20-17-315-015-0000 20-17-315-015-0000 20-17-315-015-0000 20-17-315-015-0000 20-17-315-015-0000 20-17-315-015-0000 20-17-315-015-0000 20-17-315-015-0000 20-17-315-015-0000 20-17-315-015-0000 20-17-315-015-0000 20-17-315-015-0000 20-17-315-015-0000 20-17-315-015-0000 20-17-315-015-0000 20-17-315-015-0000 20-17-315-015-0000 | 1516 W 62ND ST 6156 S ADA ST 5788 S RACINE AVE 5616 S ASHLAND AVE 5650 S ASHLAND AVE 5650 S ASHLAND AVE 5829 S LOOMIS BLVD 1342 W 59TH ST 6154 S ABERDEEN ST 5900 S BISHOP ST 1325 W 59TH ST 5841 S ADA ST 5635 S ELIZABETH ST 6209 S ADA ST 5727 S ASHLAND AVE 5731 S ASHLAND AVE 5731 S ASHLAND AVE 5731 S ASHLAND AVE 5731 S ASHLAND AVE 5756 S ABERDEEN ST 6201 S MARSHFIELD AVE 5956 S ABERDEEN ST 5753 S ASHLAND AVE | Owned by City | RS-3 RT-4 B1-1 B3-2 B3-2 M1-1 M1-1 RS-3 C1-1 M1-1 RS-3 RT-4 PD 1142 PD 1142 RS-3 RS-3 RS-3 RS-3 RS-3 | 16 WEST ENGLEWOOD 16 ENGLEWOOD 16 ENGLEWOOD | Unverified | |
| 20-17-317-038-0000 20-17-320-047-0000 20-18-215-028-0000 20-18-215-040-0000 20-18-215-040-0000 20-18-215-040-0000 20-17-128-005-0000 20-17-128-005-0000 20-17-305-001-0000 20-17-305-001-0000 20-17-305-001-0000 20-17-305-001-0000 20-17-310-0000 20-17-310-0000 20-17-310-0000 20-17-310-0000 20-17-310-0000 20-17-310-0000 20-17-315-001-0000 20-17-315-001-0000 20-17-315-001-0000 20-17-315-001-0000 20-17-315-001-0000 20-17-316-018-0000 20-17-316-018-0000 20-17-316-018-0000 20-17-316-018-0000 20-17-316-018-0000 | 1516 W 62ND ST 6156 S ADA ST 5758 S RACINE AVE 5616 S ASHLAND AVE 5650 S ASHLAND AVE 5650 S ASHLAND AVE 5650 S ASHLAND AVE 5629 S LOOMIS BLVD 1342 W 59TH ST 6145 A BRENDEEN ST 5900 S BISHOP ST 1325 W 59TH ST 5841 S ADA ST 5635 S ELIZABETH ST 6209 S ADA ST 5727 S ASHLAND AVE 5731 S ASHLAND AVE 6011 S ABERDEEN ST 6011 S ELIZABETH ST 6012 S MELIZABETH ST 6013 S ELIZABETH ST 6015 S ELIZABETH ST 6015 S ELIZABETH ST 5015 S ASHLAND AVE 5731 S ASHLAND AVE 5735 S ASHLAND AVE 5753 S ASHLAND AVE 5956 S ABERDEEN ST 5753 S ASHLAND AVE 5401 S WOLCOTT AVE | Owned by City | RS-3 RT-4 B1-1 B3-2 B3-2 M1-1 M1-1 RS-3 C1-1 C1-1 M1-1 RS-3 RT-4 PD 1142 RS-3 RS-3 RS-3 RS-3 RS-3 RS-3 RS-3 RS-3 | 16 WEST ENGLEWOOD 16 ENGLEWOOD 16 WEST ENGLEWOOD | Unverified | |
| 20-17-317-038-0000 20-17-320-047-0000 20-18-215-045-0000 20-18-215-042-0000 20-18-215-042-0000 20-18-215-042-0000 20-17-128-015-0000 20-17-128-015-0000 20-17-302-003-0000 20-17-302-003-0000 20-17-302-003-0000 20-17-305-0000 20-17-115-015-0000 20-17-116-013-0000 20-17-315-010-0000 20-17-315-010-0000 20-17-315-010-0000 20-17-315-010-0000 20-17-315-01-0000 20-17-315-01-0000 20-17-315-01-0000 20-17-315-01-0000 20-17-315-01-0000 20-17-315-01-0000 20-17-315-01-0000 20-17-315-01-0000 20-17-315-01-0000 20-17-315-01-0000 20-17-315-01-0000 20-17-315-01-0000 20-17-315-01-0000 20-17-315-01-0000 20-17-315-01-0000 20-17-315-01-0000 20-17-315-01-0000 20-17-315-01-0000 | 1516 W 62ND ST 6156 S ADA ST 5758 S RACINE AVE 5616 S ASHLAND AVE 5650 S ASHLAND AVE 5650 S ASHLAND AVE 5829 S LOOMIS BLVD 1342 W 59TH ST 6154 S ABENDEEN ST 5900 S BISHOP ST 1325 W 59TH ST 5841 S ADA ST 5635 S ELIZABETH ST 6209 S ADA ST 5727 S ASHLAND AVE 5731 S ASHLAND AVE 5733 S ASHLAND AVE 5753 S ASHLAND AVE 5753 S ASHLAND AVE 5753 S ASHLAND AVE 5751 S W 63RD ST | Owned by City | RS-3 RT-4 B1-1 B3-2 B3-2 M1-1 M1-1 RS-3 C1-1 C1-1 M1-1 RS-3 RT-4 PD 1142 PD 1142 RS-3 RS-3 RS-3 RS-3 RS-3 RS-3 RS-3 RS-3 | 16 WEST ENGLEWOOD 16 NEW CITY 16 CHICAGO LAWN | Unverified | 11/10/1999 |
| 20-17-317-038-0000 20-17-320-047-0000 20-18-215-045-0000 20-18-215-042-0000 20-18-215-042-0000 20-18-215-042-0000 20-17-128-005-0000 20-17-128-005-0000 20-17-302-003-0000 20-17-302-003-0000 20-17-302-003-0000 20-17-315-015-0000 20-17-315-015-0000 20-17-315-015-0000 20-17-315-015-0000 20-17-315-010-0000 20-17-315-001-0000 20-17-315-001-0000 20-17-316-009-0000 20-17-316-009-0000 20-17-316-009-0000 20-17-316-009-0000 20-17-316-009-0000 20-17-316-009-0000 20-17-316-009-0000 20-17-316-009-0000 20-17-316-009-0000 20-17-316-009-0000 20-17-316-0000 20-17-316-0000 20-17-316-0000 20-17-316-0000 20-17-316-0000 20-17-316-0000 20-17-316-0000 20-17-316-0000 20-17-316-0000 20-17-316-00000 20-17-316-00000 20-17-316-00000 20-17-316-00000000000000000000000000000000000 | 1516 W 62ND ST 6156 S ADA ST 5788 S RACINE AVE 5616 S ASHLAND AVE 5650 S ASHLAND AVE 5650 S ASHLAND AVE 5829 S LOOMIS BLVD 1342 W 59TH ST 6154 S ABERDEEN ST 5900 S BISHOP ST 1325 W 59TH ST 5841 S ADA ST 5635 S ELIZABETH ST 6209 S ADA ST 5727 S ASHLAND AVE 5731 S ASHLAND AVE 5736 S ABERDEEN ST 6201 S MARSHFIELD AVE 5956 S ABERDEEN ST 5753 S ASHLAND AVE 5401 S WOLCOTT AVE 5401 S WOLCOTT AVE | Owned by City | RS-3 RT-4 B1-1 B3-2 B3-2 M1-1 M1-1 RS-3 C1-1 M1-1 RS-3 RT-4 PD 1142 PD 1142 RS-3 RS-3 RS-3 RS-3 RS-3 RS-3 RS-3 RS-3 | 16 WEST ENGLEWOOD | Unverified | |
| 20-17-317-038-0000 20-17-320-047-0000 20-18-215-028-0000 20-18-215-040-0000 20-18-215-040-0000 20-18-215-040-0000 20-17-128-005-0000 20-17-128-005-0000 20-17-128-005-0000 20-17-305-001-0000 20-17-305-001-0000 20-17-305-001-0000 20-17-305-001-0000 20-17-310-0000 20-17-310-0000 20-17-310-0000 20-17-310-0000 20-17-410-002-0000 20-17-410-002-0000 20-17-401-0046-0000 20-17-401-006-0000 20-17-401-001-0000 20-17-401-0000 20-17-401-0000 20-17-401-0000 20-17-401-0000 20-17-401-0000 20-17-401-0000 20-17-401-0000 20-17-401-0000 20-17-401-0000 20-17-401-0000 20-17-401-0000 20-17-401-0000 20-17-201-0000 | 1516 W 62ND ST 6156 S ADA ST 5758 S RACINE AVE 5616 S ASHLAND AVE 5650 S ASHLAND AVE 5650 S ASHLAND AVE 5650 S ASHLAND AVE 5629 S LOOMIS BLVD 1342 W 59TH ST 6145 A BRENDEEN ST 5900 S BISHOP ST 1325 W 59TH ST 5841 S ADA ST 5635 S ELIZABETH ST 6209 S ADA ST 5727 S ASHLAND AVE 5731 S ASHLAND AVE 6011 S ABERDEEN ST 6011 S ELIZABETH ST 6012 S MARSHFIELD AVE 5956 S ABERDEEN ST 5735 A SASHLAND AVE 5753 S ASHLAND AVE 5956 S ABERDEEN ST 5753 S ASHLAND AVE 5951 S W 63RD ST 1201 W 63RD ST | Owned by City | RS-3 RT-4 B1-1 B3-2 B3-2 B3-2 M1-1 M1-1 RS-3 C1-1 C1-1 M1-1 RS-3 RT-4 PD 1142 RS-3 RS-3 RS-3 RS-3 RS-3 RS-3 RS-3 RS-3 | 16 WEST ENGLEWOOD | Unverified | 11/10/1999 |
| 20-17-317-038-0000 20-17-320-047-0000 20-18-215-042-0000 20-18-215-042-0000 20-18-215-042-0000 20-18-215-042-0000 20-17-128-015-0000 20-17-128-015-0000 20-17-302-003-0000 20-17-302-003-0000 20-17-302-003-0000 20-17-302-003-0000 20-17-115-015-0000 20-17-116-013-0000 20-17-116-013-0000 20-17-315-001-0000 20-17-315-001-0000 20-17-315-001-0000 20-17-315-001-0000 20-17-315-001-0000 20-17-315-001-0000 20-17-315-001-0000 20-17-315-001-0000 20-17-315-001-0000 20-17-315-001-0000 20-17-315-001-0000 20-17-315-001-0000 20-17-315-001-0000 20-17-315-001-0000 20-17-315-001-0000 20-17-315-001-0000 20-17-315-0000 20-17-315-0000 20-17-315-0000 20-17-315-0000 | 1516 W 62ND ST 6156 S ADA ST 5758 S RACINE AVE 5616 S ASHLAND AVE 5650 S ASHLAND AVE 5650 S ASHLAND AVE 5829 S LOOMIS BLVD 1342 W 59TH ST 6154 S ABENDEEN ST 5900 S BISHOP ST 1325 W 59TH ST 5841 S ADA ST 5635 S ELIZABETH ST 6209 S ADA ST 5727 S ASHLAND AVE 5731 S ASHLAND AVE 5750 S SHERDEEN ST 5753 S ASHLAND AVE 5401 S WOLCOTT AVE 551 W 63RD ST 1201 W 63RD ST 1201 W 63RD ST 5750 S GREEN ST | Owned by City | RS-3 RT-4 B1-1 B3-2 B3-2 M1-1 M1-1 RS-3 C1-1 C1-1 M1-1 RS-3 RT-4 PD 1142 PD 1142 RS-3 RS-3 RS-3 RS-3 RS-3 RS-3 RS-3 RS-3 | 16 WEST ENGLEWOOD 16 NEW CITY 16 CHICAGO LAWN 16 WEST ENGLEWOOD 16 ENGLEWOOD 16 ENGLEWOOD 16 ENGLEWOOD 16 ENGLEWOOD 16 ENGLEWOOD | Unverified | 11/10/1999 - 7/9/1999 - |
| 20-17-317-038-0000 20-17-320-047-0000 20-18-215-042-0000 20-18-215-042-0000 20-18-215-042-0000 20-18-215-042-0000 20-17-128-015-0000 20-17-128-015-0000 20-17-1305-001-0000 20-17-302-003-0000 20-17-305-001-0000 20-17-315-011-0000 20-17-315-001-0000 20-17-315-001-0000 20-17-315-001-0000 20-17-315-001-0000 20-17-316-009-0000 20-17-316-009-0000 20-17-316-009-0000 20-17-316-009-0000 20-17-316-009-0000 20-17-316-009-0000 20-17-316-009-0000 20-17-316-009-0000 20-17-316-009-0000 20-17-316-009-0000 20-17-316-009-0000 20-17-316-009-0000 20-17-316-009-0000 20-17-316-018-0000 20-17-316-018-0000 20-17-316-018-0000 20-17-316-018-0000 20-17-316-018-0000 20-17-316-018-0000 20-17-316-018-0000 20-17-316-018-0000 20-17-316-018-0000 20-17-316-018-0000 20-17-316-018-0000 | 1516 W 62ND ST 6156 S ADA ST 5788 S RACINE AVE 5616 S ASHLAND AVE 5650 S ASHLAND AVE 5650 S ASHLAND AVE 5829 S LOOMIS BLVD 1342 W 59TH 5T 6154 S ABERDEEN ST 5900 S BISHOP ST 1325 W 59TH ST 5841 S ADA ST 5635 S ELIZABETH ST 6209 S ADA ST 5727 S ASHLAND AVE 5731 S W 59TH ST 6201 S MARSHFIELD AVE 5756 S ABERDEEN ST 5750 S GREEN ST | Owned by City | RS-3 RT-4 B1-1 B3-2 B3-2 M1-1 M1-1 RS-3 C1-1 M1-1 RS-3 RT-4 PD 1142 PD 1142 RS-3 RS-3 RS-3 RS-3 RS-3 RS-3 RS-3 RS-3 | 16 WEST ENGLEWOOD 16 ENGLEWOOD 16 ENGLEWOOD 16 WEST ENGLEWOOD 16 WEST ENGLEWOOD 16 ENGLEWOOD | Unverified | 11/10/1999 |
| 20-17-317-038-0000 20-17-320-047-0000 20-18-215-042-0000 20-18-215-042-0000 20-18-215-042-0000 20-18-215-042-0000 20-17-128-015-0000 20-17-128-015-0000 20-17-302-003-0000 20-17-302-003-0000 20-17-302-003-0000 20-17-302-003-0000 20-17-115-015-0000 20-17-116-013-0000 20-17-116-013-0000 20-17-315-001-0000 20-17-315-001-0000 20-17-315-001-0000 20-17-315-001-0000 20-17-315-001-0000 20-17-315-001-0000 20-17-315-001-0000 20-17-315-001-0000 20-17-315-001-0000 20-17-315-001-0000 20-17-315-001-0000 20-17-315-001-0000 20-17-315-001-0000 20-17-315-001-0000 20-17-315-001-0000 20-17-315-001-0000 20-17-315-0000 20-17-315-0000 20-17-315-0000 20-17-315-0000 | 1516 W 62ND ST 6156 S ADA ST 5758 S RACINE AVE 5616 S ASHLAND AVE 5650 S ASHLAND AVE 5650 S ASHLAND AVE 5829 S LOOMIS BLVD 1342 W 59TH ST 6154 S ABENDEEN ST 5900 S BISHOP ST 1325 W 59TH ST 5841 S ADA ST 5635 S ELIZABETH ST 6209 S ADA ST 5727 S ASHLAND AVE 5731 S ASHLAND AVE 5750 S SHERDEEN ST 5753 S ASHLAND AVE 5401 S WOLCOTT AVE 551 W 63RD ST 1201 W 63RD ST 1201 W 63RD ST 5750 S GREEN ST | Owned by City | RS-3 RT-4 B1-1 B3-2 B3-2 M1-1 M1-1 RS-3 C1-1 C1-1 M1-1 RS-3 RT-4 PD 1142 PD 1142 RS-3 RS-3 RS-3 RS-3 RS-3 RS-3 RS-3 RS-3 | 16 WEST ENGLEWOOD 16 NEW CITY 16 CHICAGO LAWN 16 WEST ENGLEWOOD 16 ENGLEWOOD 16 ENGLEWOOD 16 ENGLEWOOD 16 ENGLEWOOD 16 ENGLEWOOD | Unverified | 11/10/1999 - 7/9/1999 - |
| 20-17-317-038-0000 20-17-320-047-0000 20-18-215-028-0000 20-18-215-040-0000 20-18-215-040-0000 20-18-215-040-0000 20-17-128-005-0000 20-17-128-005-0000 20-17-128-005-0000 20-17-305-001-0000 20-17-305-001-0000 20-17-305-001-0000 20-17-305-001-0000 20-17-310-0000 20-17-310-0000 20-17-310-0000 20-17-410-0000 20-17-410-002-0000 20-17-410-002-0000 20-17-401-0046-0000 20-17-401-006-0000 20-17-401-007-0000 20-17-201-0000 20-17-201-0000 20-17-201-0000 20-17-201-0000 20-17-201-0000 20-17-201-0000 20-17-211-024-0000 20-17-211-024-0000 20-17-211-024-0000 20-19-316-026-0000 20-19-316-026-0000 20-19-316-026-0000 | 1516 W 62ND ST 6156 S ADA ST 6156 S ADA ST 5788 S RACINE AVE 5616 S ASHLAND AVE 5650 S ASHLAND AVE 5650 S ASHLAND AVE 5650 S ASHLAND AVE 5829 S LOOMIS BLVD 1342 W 59TH ST 6154 S ABRENEEN ST 5900 S BISHOP ST 1325 W 59TH ST 5841 S ADA ST 5635 S ELIZABETH ST 6209 S ADA ST 5727 S ASHLAND AVE 6011 S ABERDEEN ST 6011 S ELIZABETH ST 6011 S ELIZABETH ST 6011 S ELIZABETH ST 6011 S ELIZABETH ST 6011 S ABRIAND AVE 5731 S ASHLAND AVE 5731 S ASHLAND AVE 5731 S ASHLAND AVE 5956 S ABERDEEN ST 6201 S MARSHFIELD AVE 5956 S ABERDEEN ST 5753 S ASHLAND AVE 5401 S WOLCOTT AVE 2551 W 63RD ST 1201 W 63RD ST 1201 W 63RD ST 5750 S GREEN ST 5600 S MORGAN ST 2048 W 68TH PL 6723 S WINCHESTER AVE | Owned by City | RS-3 RT-4 B1-1 B3-2 B3-2 B3-2 M1-1 M1-1 RS-3 C1-1 C1-1 M1-1 RS-3 RT-4 PD 1142 RS-3 RS-3 RS-3 RS-3 RS-3 RS-3 RS-3 RS-3 | 16 WEST ENGLEWOOD 16 ENGLEWOOD 16 WEST ENGLEWOOD 16 ENGLEWOOD 16 WEST ENGLEWOOD 16 WEST ENGLEWOOD 16 ENGLEWOOD 16 WEST ENGLEWOOD 16 ENGLEWOOD | Unverified | 11/10/1999 - 7/9/1999 - |
| 20-17-317-038-0000 20-17-320-047-0000 20-18-215-045-0000 20-18-215-042-0000 20-18-215-042-0000 20-18-215-042-0000 20-17-128-015-0000 20-17-128-015-0000 20-17-128-015-0000 20-17-302-003-0000 20-17-302-003-0000 20-17-302-003-0000 20-17-315-015-0000 20-17-315-001-0000 20-17-316-013-0000 20-17-316-013-0000 20-17-316-013-0000 20-17-316-013-0000 20-17-315-001-0000 20-17-315-001-0000 20-17-315-001-0000 20-17-315-001-0000 20-17-315-001-0000 20-17-315-001-0000 20-17-315-001-0000 20-17-315-001-0000 20-17-315-001-0000 20-17-315-001-0000 20-17-315-001-0000 20-17-315-001-0000 20-17-315-001-0000 20-17-315-001-0000 20-17-315-001-0000 20-17-315-001-0000 20-17-315-001-0000 20-17-315-001-0000 20-17-315-001-0000 | 1516 W 62ND ST 6156 S ADA ST 5788 S RACINE AVE 5616 S ASHLAND AVE 5650 S ASHLAND AVE 5650 S ASHLAND AVE 5829 S LOOMIS BLVD 1342 W 59TH ST 6154 S ABENDEEN ST 5900 S BISHOP ST 1325 W 59TH ST 6635 S ELIZABETH ST 6209 S ADA ST 5727 S ASHLAND AVE 5731 S ASHLAND AVE 5730 S SABROBEN ST 5750 S SABROBEN ST 5750 S GREEN ST 5753 S MORGAN ST 2048 W 68TH PL 6723 S WINCHESTER AVE 6716 S CARPENTER ST | Owned by City | RS-3 RT-4 B1-1 B3-2 B3-2 M1-1 M1-1 RS-3 C1-1 C1-1 M1-1 RS-3 RT-4 PD 1142 PD 1142 RS-3 RS-3 RS-3 RS-3 RS-3 RS-3 RS-3 RS-3 | 16 WEST ENGLEWOOD 16 ENGLEWOOD 16 NEW CITY 16 CHICAGO LAWN 16 WEST ENGLEWOOD 16 ENGLEWOOD 16 ENGLEWOOD 16 ENGLEWOOD 16 ENGLEWOOD 16 WEST ENGLEWOOD 16 ENGLEWOOD 16 WEST ENGLEWOOD | Unverified | 11/10/1999 - 7/9/1999 - |
| 20-17-317-038-0000 20-17-320-047-0000 20-18-215-042-0000 20-18-215-042-0000 20-18-215-042-0000 20-18-215-042-0000 20-17-128-015-0000 20-17-128-015-0000 20-17-128-015-0000 20-17-302-003-0000 20-17-302-003-0000 20-17-302-003-0000 20-17-315-015-0000 20-17-315-001-0000 20-17-316-009-0000 20-17-316-009-0000 20-17-316-009-0000 20-17-316-009-0000 20-17-316-009-0000 20-17-316-009-0000 20-17-316-009-0000 20-17-316-009-0000 20-17-316-009-0000 20-17-316-009-0000 20-17-316-009-0000 20-17-316-009-0000 20-17-316-009-0000 20-17-316-009-0000 20-17-316-018-0000 20-17-316-018-0000 20-17-316-018-0000 20-17-316-018-0000 20-17-316-018-0000 20-17-316-018-0000 20-17-316-018-0000 20-17-316-018-0000 20-17-316-018-0000 20-17-316-018-0000 20-17-316-026-0000 20-19-316-026-0000 20-19-316-026-0000 20-20-30-0000 20-20-30-0000 20-20-30-0000 20-20-30-0000 | 1516 W 62ND ST 6156 S ADA ST 5788 S RACINE AVE 5616 S ASHLAND AVE 5650 S ASHLAND AVE 5650 S ASHLAND AVE 5829 S LOOMIS BLVD 1342 W 59TH ST 6154 S ABERDEEN ST 5900 S BISHOP ST 1325 W 59TH ST 5841 S ADB ST 5635 S ELIZABETH ST 6209 S ADA ST 5727 S ASHLAND AVE 5731 S ASHLAND AVE 5730 S ABERDEEN ST 5750 S ABERDEEN ST 5750 S GREEN ST | Owned by City | RS-3 RT-4 B1-1 B3-2 B3-2 M1-1 M1-1 RS-3 C1-1 M1-1 RS-3 RT-4 PD 1142 PD 1142 RS-3 RS-3 RS-3 RS-3 RS-3 RS-3 RS-3 RS-3 | 16 WEST ENGLEWOOD 16 ENGLEWOOD 16 ENGLEWOOD 16 ENGLEWOOD 16 ENGLEWOOD 16 ENGLEWOOD 16 WEST ENGLEWOOD 16 WEST ENGLEWOOD 16 ENGLEWOOD 16 WEST ENGLEWOOD 16 WEST ENGLEWOOD 16 WEST ENGLEWOOD 16 ENGLEWOOD 16 ENGLEWOOD 16 ENGLEWOOD 16 ENGLEWOOD 16 ENGLEWOOD 16 WEST ENGLEWOOD 16 ENGLEWOOD 16 ENGLEWOOD 16 WEST ENGLEWOOD 16 WEST ENGLEWOOD | Unverified | 11/10/1999 - 7/9/1999 - |
| 20-17-317-038-0000 20-17-320-047-0000 20-18-215-042-0000 20-18-215-042-0000 20-18-215-042-0000 20-18-215-042-0000 20-17-128-005-0000 20-17-128-005-0000 20-17-128-005-0000 20-17-302-003-0000 20-17-302-003-0000 20-17-302-003-0000 20-17-315-001-0000 20-17-315-001-0000 20-17-316-009-0000 20-17-316-009-0000 20-17-316-009-0000 20-17-316-009-0000 20-17-316-009-0000 20-17-316-009-0000 20-17-316-009-0000 20-17-316-009-0000 20-17-316-009-0000 20-17-316-009-0000 20-17-316-009-0000 20-17-316-009-0000 20-17-316-009-0000 20-17-316-0000 20-17-316-0000 20-17-316-0000 20-17-316-0000 20-17-316-0000 20-17-316-0000 20-17-316-0000 20-17-316-0000 20-17-316-0000 20-17-316-0000 20-17-316-0000 20-17-316-0000 20-17-316-0000 20-17-316-0000 20-20-30000 20-20-30000 20-20-30000 20-20-30000 20-20-30000 20-20-30000 | 1516 W 62ND ST 6156 S ADA ST 5788 S RACINE AVE 5616 S ASHLAND AVE 5650 S ASHLAND AVE 5650 S ASHLAND AVE 5829 S LOOMIS BLVD 1342 W 59TH 5T 6154 S ABERDEEN ST 5900 S BISHOP ST 1325 W 59TH ST 5841 S ADB ST 5635 S ELIZABETH ST 6209 S ADA ST 5727 S ASHLAND AVE 5731 S ASHLAND AVE 5730 S GREEN ST 5750 S GREEN ST | Owned by City | RS-3 RT-4 B1-1 B3-2 B3-2 M1-1 M1-1 RS-3 C1-1 M1-1 RS-3 RT-4 PD 1142 PD 1142 RS-3 RS-3 RS-3 RS-3 RS-3 RS-3 RS-3 RS-3 | 16 WEST ENGLEWOOD 16 ENGLEWOOD 16 ENGLEWOOD 16 ENGLEWOOD 16 WEST ENGLEWOOD 16 ENGLEWOOD 16 ENGLEWOOD 16 WEST ENGLEWOOD | Unverified | 11/10/1999 - 7/9/1999 - |
| 20-17-317-038-0000 20-17-320-047-0000 20-18-215-045-0000 20-18-215-042-0000 20-18-215-042-0000 20-18-215-042-0000 20-17-128-005-0000 20-17-128-005-0000 20-17-318-005-0000 20-17-318-005-0000 20-17-319-001-0000 20-17-319-001-0000 20-17-315-001-0000 20-17-315-001-0000 20-17-315-001-0000 20-17-315-001-0000 20-17-315-001-0000 20-17-315-001-0000 20-17-315-001-0000 20-17-315-001-0000 20-17-315-001-0000 20-17-315-001-0000 20-17-315-001-0000 20-17-315-001-0000 20-17-315-001-0000 20-17-315-001-0000 20-17-315-001-0000 20-20-315-0000 20-20-315-0000 20-20-315-0000 20-20-315-0000 20-20-310-0000 20-20-310-0000 20-20-310-0000 20-20-310-0000 20-20-310-0000 20-20-310-0000 20-20-310-0000 20-20-310-0000 20-20-310-0000 20-20-310-0000 20-20-310-0000 20-20-310-0000 20-20-310-0000 20-20-310-0000 20-20-310-0000 20-20-310-0000 20-20-310-0000 20-20-310-0000 20-20-310-0000 20-20-310-0000 | 1516 W 62ND ST 6156 S ADA ST 5758 S RACINE AVE 5616 S ASHLAND AVE 5650 S ASHLAND AVE 5650 S ASHLAND AVE 5829 S LOOMIS BLVD 1342 W 59TH ST 6154 S ABERDEEN ST 5900 S BISHOP ST 1325 W 59TH ST 5841 S ADA ST 5737 S ASHLAND AVE 5731 S ASHLAND AVE 6731 S ASHLAND AVE 6731 S ASHLAND AVE 5731 S ASHLAND AVE 5731 S ASHLAND AVE 6011 S LUZABETH ST 6201 S MARSHFIELD AVE 5956 S ABERDEEN ST 5753 S ASHLAND AVE 5751 S ASHLAND AVE 5751 S ASHLAND AVE 5751 S ASHLAND ST 5753 S ASHLAND ST 5753 S ASHLAND ST 5753 S ASHLAND ST 5750 S GREEN ST | Owned by City | RS-3 RT-4 B1-1 B3-2 B3-2 M1-1 M1-1 RS-3 C1-1 C1-1 C1-1 RS-3 RT-4 PD 1142 PD 1142 PD 1142 RS-3 RS-3 RS-3 RS-3 RS-3 RS-3 RS-3 RS-3 | 16 WEST ENGLEWOOD 16 ENGLEWOOD 16 ENGLEWOOD 16 NEW CITY 16 CHICAGO LAWN 16 WEST ENGLEWOOD 16 ENGLEWOOD 16 ENGLEWOOD 16 ENGLEWOOD 16 ENGLEWOOD 16 WEST ENGLEWOOD 16 ENGLEWOOD 16 ENGLEWOOD | Unverified | 11/10/1999 - 7/9/1999 - |
| 20-17-317-038-0000 20-17-320-047-0000 20-18-215-045-0000 20-18-215-042-0000 20-18-215-042-0000 20-18-215-042-0000 20-17-128-005-0000 20-17-128-005-0000 20-17-138-0000 20-17-305-001-0000 20-17-305-001-0000 20-17-115-015-0000 20-17-115-015-0000 20-17-116-013-0000 20-17-116-013-0000 20-17-116-013-0000 20-17-116-013-0000 20-17-116-013-0000 20-17-116-013-0000 20-17-116-013-0000 20-17-116-013-0000 20-17-116-013-0000 20-17-116-013-0000 20-17-116-013-0000 20-17-116-013-0000 20-17-116-013-0000 20-17-116-013-0000 20-17-116-013-0000 20-17-116-013-0000 20-17-116-013-0000 20-20-107-007-0000 20-17-110-024-0000 20-17-110-024-0000 20-17-110-024-0000 20-17-110-024-0000 20-17-110-024-0000 20-17-110-024-0000 20-17-110-010-0000 20-20-107-007-0000 20-20-107-007-0000 20-20-107-007-0000 20-20-107-007-0000 20-20-107-018-0000 20-20-107-018-0000 20-20-107-018-0000 20-20-107-0000 20-20-107-0000 20-20-108-0000 20-20-108-0000 20-20-108-0000 20-20-108-0000 | 1516 W 62ND ST 6156 S ADA ST 5788 S RACINE AVE 5616 S ASHLAND AVE 5650 S ASHLAND AVE 5650 S ASHLAND AVE 5829 S LOOMIS BLVD 1342 W 59TH ST 6154 S ABERDEEN ST 5900 S BISHOP ST 1325 W 59TH ST 5841 S ADA ST 5727 S ASHLAND AVE 5731 S ASHLAND AVE 5750 S GREEN ST | Owned by City | RS-3 RT-4 B1-1 B3-2 B3-2 M1-1 M1-1 RS-3 C1-1 C1-1 RS-3 RT-4 PD 1142 PD 1142 RS-3 RS-3 RS-3 RS-3 RS-3 RS-3 RS-3 RS-3 | 16 WEST ENGLEWOOD 16 ENGLEWOOD 16 ENGLEWOOD 16 WEST ENGLEWOOD 16 ENGLEWOOD | Unverified | 11/10/1999 - 7/9/1999 - |
| 20-17-317-038-0000 20-17-320-047-0000 20-18-215-042-0000 20-18-215-042-0000 20-18-215-042-0000 20-18-215-042-0000 20-17-128-005-0000 20-17-128-005-0000 20-17-138-005-0000 20-17-302-003-0000 20-17-302-003-0000 20-17-302-003-0000 20-17-315-001-0000 20-17-315-001-0000 20-17-316-009-0000 20-17-316-009-0000 20-17-316-009-0000 20-17-316-009-0000 20-17-316-009-0000 20-17-316-009-0000 20-17-316-009-0000 20-17-316-009-0000 20-17-316-009-0000 20-17-316-009-0000 20-17-316-009-0000 20-17-316-009-0000 20-17-316-009-0000 20-17-316-009-0000 20-17-316-0000 20-17-316-0000 20-17-316-0000 20-17-316-0000 20-17-316-0000 20-17-316-0000 20-17-316-0000 20-17-316-0000 20-17-316-0000 20-17-316-0000 20-17-316-0000 20-17-316-0000 20-19-316-026-0000 20-19-316-026-0000 20-20-407-001-0000 20-20-409-010-0000 20-20-409-010-0000 20-20-410-040-0000 20-20-410-040-0000 | 1516 W 62ND ST 6156 S ADA ST 5788 S RACINE AVE 5616 S ASHLAND AVE 5650 S ASHLAND AVE 5650 S ASHLAND AVE 5829 S LOOMIS BLVD 1342 W 59TH ST 6154 S ABREDEEN ST 5900 S BISHOP ST 1325 W 59TH ST 5841 S ADA ST 5635 S ELIZABETH ST 6209 S ADA ST 5727 S ASHLAND AVE 5731 S ASHLAND AVE 5730 S GREEN ST 5750 S GREEN ST | Owned by City | RS-3 RT-4 B1-1 B3-2 B3-2 M1-1 M1-1 RS-3 C1-1 C1-1 C1-1 RS-3 RT-4 PD 1142 PD 1142 RS-3 RS-3 RS-3 RS-3 RS-3 C2-2 RS-3 B1-1 C1-2 RS-3 RS-3 RS-3 RS-3 RS-3 RS-3 RS-3 RS-3 | 16 WEST ENGLEWOOD 16 ENGLEWOOD 16 ENGLEWOOD 16 ENGLEWOOD 16 WEST ENGLEWOOD 16 ENGLEWOOD 16 ENGLEWOOD 16 WEST ENGLEWOOD 16 ENGLEWOOD 16 ENGLEWOOD 16 ENGLEWOOD 16 WEST ENGLEWOOD 16 WEST ENGLEWOOD 16 WEST ENGLEWOOD 16 WEST ENGLEWOOD | Unverified | 11/10/1999 - 7/9/1999 - |
| 20-17-317-038-0000 20-17-320-047-0000 20-18-215-045-0000 20-18-215-042-0000 20-18-215-042-0000 20-18-215-042-0000 20-17-128-005-0000 20-17-128-015-0000 20-17-138-005-0000 20-17-315-0000 20-17-315-0000 20-17-315-0000 20-17-315-0000 20-17-315-0000 20-17-315-0000 20-17-315-0000 20-17-315-0000 20-17-315-0000 20-17-315-0000 20-17-315-0000 20-17-315-0000 20-17-315-0000 20-17-315-0000 20-17-315-0000 20-17-315-0000 20-17-315-0000 20-17-315-0000 20-17-315-0000 20-17-315-0000 20-17-315-0000 20-17-315-0000 20-17-315-0000 20-17-315-0000 20-17-315-0000 20-17-315-0000 20-17-315-0000 20-17-315-0000 20-17-315-0000 20-17-315-0000 20-17-315-0000 20-17-315-0000 20-17-315-0000 20-17-315-0000 20-17-315-0000 20-17-315-0000 20-17-315-0000 20-17-315-0000 20-20-310-0000 20-20-310-0000 20-20-310-0000 20-20-310-0000 20-20-310-0000 20-20-310-0000 20-20-310-0000 20-20-310-0000 20-20-310-0000 20-20-310-0000 20-20-310-0000 20-20-310-0000 20-20-310-0000 20-20-310-0000 20-20-310-0000 20-20-310-0000 20-20-310-0000 20-20-310-0000 20-20-310-0000 20-20-310-0000 20-20-310-0000 20-20-310-0000 20-20-310-0000 20-20-310-0000 20-20-310-0000 20-20-310-0000 20-20-310-0000 20-20-310-0000 20-20-310-0000 20-20-310-0000 20-20-310-0000 20-20-310-0000 20-20-310-0000 20-20-310-0000 20-20-310-0000 20-20-310-0000 20-20-310-0000 20-20-310-0000 20-20-310-0000 20-20-310-0000 20-20-310-0000 20-20-310-0000 20-20-310-0000 20-20-310-0000 20-20-310-0000 20-20-310-0000 20-20-310-0000 20-20-310-0000 20-20-310-0000 20-20-310-0000 | 1516 W 62ND ST 6156 S ADA ST 5758 S RACINE AVE 5616 S ASHLAND AVE 5650 S ASHLAND AVE 5650 S ASHLAND AVE 5829 S LOOMIS BLVD 1342 W 59TH ST 6154 S ABERDEEN ST 5900 S BISHOP ST 1325 W 59TH ST 5841 S ADA ST 5635 S ELIZABETH ST 6209 S ADA ST 5727 S ASHLAND AVE 5731 S ASHLAND AVE 6011 S ABERDEEN ST 6001 S ELIZABETH ST 6201 S ADA ST 5727 S ASHLAND AVE 5731 S ASHLAND AVE 5735 S ASHLAND AVE 5750 S GREEN ST 5753 S ASHLAND AVE 5751 S WORDEN ST 5750 S GREEN ST | Owned by City | RS-3 RT-4 B1-1 B3-2 B3-2 M1-1 M1-1 RS-3 C1-1 C1-1 C1-1 RS-3 RT-4 PD 1142 PD 1142 PD 1142 RS-3 RS-3 RS-3 RS-3 RS-3 RS-3 RS-3 C1-2 RS-3 RS-3 RS-3 RS-3 RS-3 RS-3 RS-3 RS-3 | 16 WEST ENGLEWOOD 16 ENGLEWOOD 16 NEW CITY 16 CHICAGO LAWN 16 WEST ENGLEWOOD 16 ENGLEWOOD 16 ENGLEWOOD 16 ENGLEWOOD 16 WEST ENGLEWOOD 16 ENGLEWOOD 16 WEST ENGLEWOOD | Unverified | 11/10/1999 - 7/9/1999 - |
| 20-17-317-038-0000 20-17-320-047-0000 20-18-215-045-0000 20-18-215-042-0000 20-18-215-042-0000 20-18-215-042-0000 20-17-128-005-0000 20-17-128-005-0000 20-17-138-0000 20-17-305-001-0000 20-17-305-001-0000 20-17-115-015-0000 20-17-115-015-0000 20-17-116-015-0000 20-17-116-015-0000 20-17-116-015-0000 20-17-116-015-0000 20-17-116-015-0000 20-17-116-015-0000 20-17-116-015-0000 20-17-116-015-0000 20-17-116-015-0000 20-17-116-015-0000 20-17-116-015-0000 20-17-116-015-0000 20-17-116-015-0000 20-17-116-015-0000 20-17-116-015-0000 20-17-116-015-0000 20-17-116-015-0000 20-17-116-015-0000 20-17-116-015-0000 20-17-116-015-0000 20-20-107-007-0000 20-20-107-007-0000 20-20-107-007-0000 20-20-107-007-0000 20-20-107-007-0000 20-20-107-007-0000 20-20-107-007-0000 20-20-107-005-0000 20-20-107-005-0000 20-20-107-005-0000 20-20-116-0000 20-20-116-0000 20-20-116-0000 20-20-116-0000 20-20-116-0000 20-20-116-0000 20-20-116-0000 20-20-116-0000 20-20-116-0000 20-20-116-0000 20-20-116-0000 20-20-20-116-0000 | 1516 W 62ND ST 6156 S ADA ST 5788 S RACINE AVE 5616 S ASHLAND AVE 5650 S ASHLAND AVE 5650 S ASHLAND AVE 5829 S LOOMIS BLVD 1342 W 59TH ST 6154 S ABERDEEN ST 5900 S BISHOP ST 1325 W 59TH ST 5635 S ELIZABETH ST 6209 S ADA ST 5727 S ASHLAND AVE 5731 S ASHLAND ST 6001 S MERDEEN ST 5750 S GREEN ST | Owned by City | RS-3 RT-4 B1-1 B3-2 B3-2 M1-1 M1-1 RS-3 C1-1 C1-1 RS-3 RT-4 PD 1142 PD 1142 PD 1142 RS-3 RS-3 RS-3 RS-3 RS-3 RS-3 RS-3 RS-3 | 16 WEST ENGLEWOOD 16 ENGLEWOOD 16 ENGLEWOOD 16 ENGLEWOOD 16 WEST ENGLEWOOD 16 ENGLEWOOD 16 WEST ENGLEWOOD | Unverified | 11/10/1999 - 7/9/1999 - |
| 20-17-317-038-0000 20-17-320-047-0000 20-18-215-042-0000 20-18-215-042-0000 20-18-215-042-0000 20-18-215-042-0000 20-17-128-005-0000 20-17-128-005-0000 20-17-128-005-0000 20-17-302-003-0000 20-17-302-003-0000 20-17-302-003-0000 20-17-315-001-0000 20-17-315-001-0000 20-17-315-001-0000 20-17-316-009-0000 20-17-316-009-0000 20-17-316-009-0000 20-17-316-009-0000 20-17-316-009-0000 20-17-316-009-0000 20-17-316-009-0000 20-17-316-009-0000 20-17-316-009-0000 20-17-316-009-0000 20-17-316-009-0000 20-17-316-009-0000 20-17-316-009-0000 20-17-316-009-0000 20-17-316-009-0000 20-17-316-009-0000 20-17-316-009-0000 20-17-316-009-0000 20-17-316-009-0000 20-20-309-010-0000 20-20-309-010-0000 20-20-410-0000 20-20-20-309-010-0000 20-20-20-309-010-0000 20-20-20-309-0000 20-20-313-016-0000 20-20-20-37-0000 20-20-20-37-0000 20-20-20-37-0000 20-20-213-016-0000 20-20-213-016-0000 20-20-213-016-0000 20-20-216-017-0000 | 1516 W 62ND ST 6156 S ADA ST 5788 S RACINE AVE 5616 S ASHLAND AVE 5650 S ASHLAND AVE 5650 S ASHLAND AVE 5829 S LOOMIS BLVD 1342 W 59TH ST 6154 S ABREDEEN ST 5900 S BISHOP ST 1325 W 59TH ST 5841 S ADA ST 5635 S ELIZABETH ST 6209 S ADA ST 5727 S ASHLAND AVE 5731 S ASHLAND AVE 5730 S GREEN ST 5750 S GREEN ST | Owned by City | RS-3 RT-4 B1-1 B3-2 B3-2 M1-1 M1-1 RS-3 C1-1 C1-1 C1-1 RS-3 RT-4 PD 1142 PD 1142 RS-3 RS-3 RS-3 RS-3 RS-3 C2-2 RS-3 RS-3 RS-3 RS-3 RS-3 RS-3 RS-3 RS-3 | 16 WEST ENGLEWOOD 16 ENGLEWOOD 16 ENGLEWOOD 16 ENGLEWOOD 16 WEST ENGLEWOOD 16 ENGLEWOOD 16 ENGLEWOOD 16 WEST ENGLEWOOD 16 ENGLEWOOD 16 ENGLEWOOD 16 WEST ENGLEWOOD | Unverified | 11/10/1999 - 7/9/1999 - |
| 20-17-317-038-0000 20-17-320-047-0000 20-18-215-042-0000 20-18-215-042-0000 20-18-215-042-0000 20-18-215-042-0000 20-17-128-005-0000 20-17-128-015-0000 20-17-128-015-0000 20-17-302-003-0000 20-17-302-003-0000 20-17-302-003-0000 20-17-315-015-0000 20-17-315-015-0000 20-17-315-015-0000 20-17-315-010-0000 20-17-315-001-0000 20-17-315-001-0000 20-17-315-001-0000 20-17-315-001-0000 20-17-315-001-0000 20-17-315-001-0000 20-17-315-001-0000 20-17-315-001-0000 20-17-315-001-0000 20-17-315-001-0000 20-17-315-001-0000 20-17-315-001-0000 20-17-315-001-0000 20-20-107-007-0000 20-107-007-0000 20-107-007-0000 20-107-007-0000 20-107-007-0000 20-107-007-0000 20-107-007-0000 20-107-007-0000 20-107-007-0000 20-20-107-007-0000 20-20-107-007-0000 20-20-107-008-0000 20-20-107-018-0000 20-20-107-018-0000 20-20-108-008-0000 20-20-118-016-0000 20-20-218-018-0000 20-20-218-018-0000 20-20-218-018-0000 20-20-218-018-0000 20-20-218-018-0000 20-20-218-018-0000 20-20-218-018-0000 20-20-218-018-0000 20-20-218-018-0000 20-20-118-017-0000 20-20-118-017-0000 20-20-118-017-0000 20-20-31-0000 20-20-31-0000 | 1516 W 62ND ST 6156 S ADA ST 5788 S RACINE AVE 5616 S ASHLAND AVE 5650 S ASHLAND AVE 5650 S ASHLAND AVE 5829 S LOOMIS BLVD 1342 W 59TH ST 6154 S ABERDEEN ST 5900 S BISHOP ST 1325 W 59TH ST 5841 S ADA ST 5735 S ELIZABETH ST 6209 S ADA ST 5727 S ASHLAND AVE 5731 S ASHLAND AVE 5736 S ABERDEEN ST 5750 S GREEN ST 5750 S GREEN ST 5760 S MORGAN ST 2048 W 68TH PL 6723 S WINCHESTER AVE 6716 S CARPENTER ST 6833 S JUSTINE ST 1223 W 63RD ST 6338 S RACINE AVE 6559 S MAY ST 6423 S ASHLAND AVE 1038 W 69TH ST 6424 S ASHLAND AVE 1038 W 69TH ST | Owned by City | RS-3 RT-4 B1-1 B3-2 B3-2 M1-1 M1-1 RS-3 C1-1 C1-1 RS-3 RT-4 PD 1142 PD 1142 PD 1142 RS-3 RS-3 RS-3 RS-3 RS-3 RS-3 RS-3 RS-3 | 16 WEST ENGLEWOOD 16 WEST ENGLEWOOD 16 WEST ENGLEWOOD | Unverified | 11/10/1999 - 7/9/1999 - |
| 20-17-317-038-0000 20-17-320-047-0000 20-18-215-042-0000 20-18-215-042-0000 20-18-215-042-0000 20-18-215-042-0000 20-17-128-005-0000 20-17-128-005-0000 20-17-128-005-0000 20-17-302-003-0000 20-17-302-003-0000 20-17-302-003-0000 20-17-315-001-0000 20-17-315-001-0000 20-17-315-001-0000 20-17-316-009-0000 20-17-316-009-0000 20-17-316-009-0000 20-17-316-009-0000 20-17-316-009-0000 20-17-316-009-0000 20-17-316-009-0000 20-17-316-009-0000 20-17-316-009-0000 20-17-316-009-0000 20-17-316-009-0000 20-17-316-009-0000 20-17-316-009-0000 20-17-316-009-0000 20-17-316-009-0000 20-17-316-009-0000 20-17-316-009-0000 20-17-316-009-0000 20-17-316-009-0000 20-20-309-010-0000 20-20-309-010-0000 20-20-410-0000 20-20-20-309-010-0000 20-20-20-309-010-0000 20-20-20-309-0000 20-20-313-016-0000 20-20-20-37-0000 20-20-20-37-0000 20-20-20-37-0000 20-20-213-016-0000 20-20-213-016-0000 20-20-213-016-0000 20-20-216-017-0000 | 1516 W 62ND ST 6156 S ADA ST 5788 S RACINE AVE 5616 S ASHLAND AVE 5650 S ASHLAND AVE 5650 S ASHLAND AVE 5829 S LOOMIS BLVD 1342 W 59TH ST 6154 S ABREDEEN ST 5900 S BISHOP ST 1325 W 59TH ST 5841 S ADA ST 5635 S ELIZABETH ST 6209 S ADA ST 5727 S ASHLAND AVE 5731 S ASHLAND AVE 5730 S GREEN ST 5750 S GREEN ST | Owned by City | RS-3 RT-4 B1-1 B3-2 B3-2 M1-1 M1-1 RS-3 C1-1 C1-1 C1-1 RS-3 RT-4 PD 1142 PD 1142 PD 1142 RS-3 RS-3 RS-3 RS-3 RS-3 RS-3 RS-3 RS-3 | 16 WEST ENGLEWOOD 16 ENGLEWOOD 16 ENGLEWOOD 16 ENGLEWOOD 16 WEST ENGLEWOOD 16 ENGLEWOOD 16 ENGLEWOOD 16 WEST ENGLEWOOD 16 ENGLEWOOD 16 ENGLEWOOD 16 WEST ENGLEWOOD | Unverified | 11/10/1999 - 7/9/1999 - |
| 20-17-317-038-0000 20-17-320-047-0000 20-18-215-045-0000 20-18-215-042-0000 20-18-215-042-0000 20-18-215-042-0000 20-17-128-005-0000 20-17-128-005-0000 20-17-138-005-0000 20-17-303-0000 20-17-303-0000 20-17-303-0000 20-17-303-0000 20-17-315-001 20-17-315-001 20-17-315-001 20-17-315-001 20-17-315-001 20-17-315-001 20-17-315-001 20-17-315-001 20-17-315-001 20-17-315-001 20-17-315-001 20-17-315-001 20-17-315-001 20-17-315-001 20-17-315-001 20-17-315-001 20-17-315-001 20-17-315-001 20-17-315-001 20-17-315-001 20-17-315-001 20-17-315-001 20-17-315-001 20-17-315-001 20-17-315-001 20-17-315-001 20-17-315-001 20-17-315-001 20-17-315-001 20-17-315-001 20-17-315-001 20-17-315-001 20-17-315-001 20-17-315-001 20-17-315-001 20-17-315-001 20-17-315-001 20-17-315-001 20-17-315-001 20-20-309-0114-0000 20-20-309-0114-0000 20-20-309-0114-0000 20-20-319-0000 20-20-310-0000 20-20-310-0000 20-20-310-0000 20-20-310-0000 20-20-310-0000 20-20-310-0000 20-20-310-0000 20-20-310-0000 20-20-310-0000 20-20-310-0000 20-20-310-0000 20-20-310-0000 20-20-310-0000 20-20-310-0000 20-20-310-0000 20-20-310-0000 20-20-310-0000 20-20-310-0000 20-20-310-0000 20-20-310-0000 20-20-310-0000 20-20-310-0000 20-20-310-0000 20-20-310-0000 20-20-310-0000 20-20-310-0000 20-20-310-0000 20-20-310-0000 20-20-310-0000 20-20-310-0000 20-20-310-0000 20-20-310-0000 20-20-310-0000 20-20-310-0000 20-20-310-0000 20-20-310-0000 20-20-310-0000 20-20-310-0000 20-20-310-0000 20-20-310-0000 20-20-310-0000 20-20-310-0000 20-20-310-0000 20-20-310-0000 20-20-310-0000 20-20-310-0000 20-20-310-0000 20-20-310-0000 20-20-310-0000 20-20-310-0000 20-20-310-0000 20-20-310-0000 20-20-310-0000 20-20-310-0000 20-20-310-0000 20-20-310-0000 20-20-310-0000 20-20-310-0000 20-20-310-0000 20-20-310-0000 20-20-310-0000 20-20-310-0000 20-20-310-0000 20-20-310-0000 20-20-310-0000 20-20-310-0000 20-20-310-0000 20-20-310-0000 20-310-310000 20-310-310000 20-310-310000000000000000000000000000000 | 1516 W 62ND ST 6156 S ADA ST 5788 S RACINE AVE 5616 S ASHLAND AVE 5650 S ASHLAND AVE 5650 S ASHLAND AVE 5829 S LOOMIS BLVD 1342 W 59TH ST 6154 S ABERDEEN ST 5900 S BISHOP ST 1325 W 59TH ST 5841 S ADE ST 5727 S ASHLAND AVE 5731 S ASHLAND ST 5750 S GREEN ST 1201 W 63RD ST 1203 S WINCHESTER AVE 6716 S CARPENTER ST 6833 S JUSTINE ST 1223 W 63RD ST 1233 W 63RD ST 1233 W 63RD ST 1243 S W 65RD ST 1253 W 63RD ST 1253 W 63RD ST 1263 S W 65RD ST 1275 S S S S S S S S S S S S S S S S S S S | Owned by City | RS-3 RT-4 B1-1 B3-2 B3-2 M1-1 M1-1 RS-3 C1-1 C1-1 C1-1 RS-3 RT-4 PD 1142 PD 1142 PD 1142 RS-3 RS-3 RS-3 RS-3 RS-3 RS-3 RS-3 RS-3 | 16 WEST ENGLEWOOD 16 ENGLEWOOD 16 WEST ENGLEWOOD 16 ENGLEWOOD 16 ENGLEWOOD 16 WEST ENGLEWOOD | Unverified | 11/10/1999 - 7/9/1999 - |
| 20-17-317-038-0000 20-17-320-047-0000 20-18-215-042-0000 20-18-215-042-0000 20-18-215-042-0000 20-18-215-042-0000 20-17-128-005-0000 20-17-128-005-0000 20-17-128-005-0000 20-17-302-003-0000 20-17-302-003-0000 20-17-302-003-0000 20-17-302-003-0000 20-17-115-015-0000 20-17-115-015-0000 20-17-116-009-0000 20-17-116-009-0000 20-17-116-009-0000 20-17-116-009-0000 20-17-116-009-0000 20-17-116-009-0000 20-17-116-009-0000 20-17-116-009-0000 20-17-116-009-0000 20-17-116-009-0000 20-17-116-009-0000 20-17-116-009-0000 20-17-116-009-0000 20-17-116-009-0000 20-17-116-009-0000 20-17-116-009-0000 20-17-116-009-0000 20-17-116-009-0000 20-17-116-009-0000 20-17-116-009-0000 20-17-116-009-0000 20-19-10-009-0000 20-19-10-009-0000 20-20-107-0018-0000 20-20-117-018-0000 20-20-118-016-0000 20-20-118-016-0000 20-20-118-016-0000 20-20-118-016-0000 20-20-118-016-0000 20-20-118-016-0000 20-20-118-016-0000 20-20-118-016-0000 20-20-118-016-0000 20-20-118-016-0000 20-20-118-016-0000 20-20-118-016-0000 20-20-118-016-0000 20-20-118-016-0000 20-20-118-016-0000 20-20-118-016-0000 20-20-118-016-0000 20-20-118-016-0000 20-20-118-016-0000 20-20-118-016-0000 20-20-118-016-0000 20-20-118-016-0000 20-20-118-016-0000 20-20-118-016-0000 | 1516 W 62ND ST 6156 S ADA ST 5788 S RACINE AVE 5616 S ASHLAND AVE 5650 S ASHLAND AVE 5650 S ASHLAND AVE 5829 S LOOMIS BLVD 1342 W 59TH ST 6154 S ABRENDEN ST 5900 S BISHOP ST 1325 W 59TH ST 5635 S ELIZABETH ST 6209 S ADA ST 5727 S ASHLAND AVE 5731 S ASHLAND AVE 5730 S GREEN ST 5750 | Owned by City | RS-3 RT-4 B1-1 B3-2 B3-2 M1-1 M1-1 RS-3 C1-1 C1-1 C1-1 RS-3 RT-4 PD 1142 PD 1142 RS-3 RS-3 RS-3 RS-3 RS-3 C2-2 RS-3 RS-3 RS-3 RS-3 RS-3 RS-3 RS-3 RS-3 | 16 WEST ENGLEWOOD 16 ENGLEWOOD 16 ENGLEWOOD 16 ENGLEWOOD 16 WEST ENGLEWOOD 16 ENGLEWOOD 16 ENGLEWOOD 16 WEST ENGLEWOOD 16 ENGLEWOOD 16 WEST ENGLEWOOD 16 ENGLEWOOD 16 WEST ENGLEWOOD | Unverified | 11/10/1999 - 7/9/1999 - |
| 20-17-317-038-0000 20-17-327-047-0000 20-18-215-045-0000 20-18-215-042-0000 20-18-215-042-0000 20-18-215-042-0000 20-17-128-005-0000 20-17-128-005-0000 20-17-128-005-0000 20-17-302-003-0000 20-17-302-003-0000 20-17-302-003-0000 20-17-315-001-0000 20-17-315-001-0000 20-17-315-001-0000 20-17-315-001-0000 20-17-315-001-0000 20-17-315-001-0000 20-17-315-001-0000 20-17-315-001-0000 20-17-315-001-0000 20-17-315-001-0000 20-17-315-001-0000 20-17-315-001-0000 20-17-315-001-0000 20-17-315-001-0000 20-17-315-001-0000 20-17-315-001-0000 20-17-315-001-0000 20-17-315-001-0000 20-20-310-0000 20-20-310-0000 20-20-310-0000 20-20-310-0000 20-20-310-0000 20-20-310-0000 20-20-310-0000 20-20-310-0000 20-20-310-0000 20-20-310-0000 20-20-310-0000 20-20-310-0000 20-20-310-0000 20-20-310-0000 20-20-310-0000 20-20-310-0000 20-20-310-0000 20-20-310-0000 20-20-310-0000 20-20-310-0000 20-20-310-0000 20-20-310-0000 20-20-310-0000 20-20-310-0000 20-20-310-0000 20-20-310-0000 20-20-310-0000 20-20-310-0000 20-20-310-0000 20-20-310-0000 20-20-310-0000 20-20-310-0000 20-20-310-0000 20-20-310-0000 20-20-310-0000 20-20-310-0000 20-20-310-0000 20-20-310-0000 20-20-310-0000 20-20-310-0000 20-20-310-0000 20-20-310-0000 20-20-310-0000 20-20-310-0000 20-20-310-0000 20-20-310-0000 20-20-310-0000 20-20-310-0000 20-20-310-0000 20-20-310-0000 20-20-310-0000 20-20-310-0000 20-20-310-0000 20-20-310-0000 20-20-310-0000 20-20-310-0000 20-20-310-0000 20-20-310-0000 20-20-310-0000 20-20-310-0000 20-20-310-0000 20-20-310-0000 20-20-310-0000 20-20-310-0000 20-20-310-0000 20-20-310-0000 20-20-310-0000 20-20-310-0000 20-20-310-0000 20-20-310-0000 20-20-310-0000 20-20-310-0000 20-20-310-0000 20-20-310-0000 20-20-310-0000 20-20-310-0000 20-20-310-0000 20-20-310-0000 20-20-310-0000 20-20-310-0000 20-20-310-0000 20-20-310-0000 20-20-310-0000 20-20-310-0000 20-20-310-0000 20-20-310-0000 20-20-310-0000 20-20-310-0000 20-20-310-0000 20-20-310-00000 20-20-310-0000 20-310-310-0000 20-310-310-0000 20-310-310-00000 20-310-310-0000 20-310-310-00000 20-310-310-30000 20-310-3100 | 1516 W 62ND ST 6156 S ADA ST 5788 S RACINE AVE 5616 S ASHLAND AVE 5650 S ASHLAND AVE 5650 S ASHLAND AVE 5650 S ASHLAND AVE 5650 S ASHLAND AVE 5829 S LOOMIS BLVD 1342 W 59TH ST 6154 S ABRENDEN ST 5900 S BISHOP ST 1325 W 59TH ST 5635 S ELIZABETH ST 6209 S ADA ST 5727 S ASHLAND AVE 5731 S ASHLAND AVE 5730 S GREEN ST 5750 | Owned by City | RS-3 RT-4 B1-1 B3-2 B3-2 M1-1 M1-1 RS-3 C1-1 C1-1 C1-1 RS-3 RT-4 PD 1142 PD 1142 PD 1142 RS-3 RS-3 RS-3 RS-3 RS-3 RS-3 RS-3 RS-3 | 16 WEST ENGLEWOOD 16 ENGLEWOOD 16 ENGLEWOOD 16 ENGLEWOOD 16 ENGLEWOOD 16 ENGLEWOOD 16 WEST ENGLEWOOD 16 WEST ENGLEWOOD 16 | Unverified | 11/10/1999 - 7/9/1999 - |
| 20-17-317-038-0000 20-17-320-047-0000 20-18-215-042-0000 20-18-215-042-0000 20-18-215-042-0000 20-18-215-042-0000 20-17-128-005-0000 20-17-128-015-0000 20-17-128-015-0000 20-17-302-003-0000 20-17-302-003-0000 20-17-302-003-0000 20-17-315-015-0000 20-17-315-015-0000 20-17-316-013-0000 20-17-316-013-0000 20-17-316-013-0000 20-17-315-001-0000 20-17-315-001-0000 20-17-315-001-0000 20-17-315-001-0000 20-17-315-001-0000 20-17-315-001-0000 20-17-315-001-0000 20-17-315-001-0000 20-17-315-001-0000 20-17-315-001-0000 20-17-315-001-0000 20-17-315-0000 20-17-315-0000 20-17-315-0000 20-17-315-0000 20-17-315-0000 20-17-315-0000 20-17-315-0000 20-17-315-0000 20-17-315-0000 20-17-315-0000 20-17-315-0000 20-17-315-0000 20-17-315-0000 20-20-309-014-0000 20-20-309-014-0000 20-20-309-014-0000 20-20-309-014-0000 20-20-309-010-0000 20-20-319-010-0000 20-20-319-010-0000 20-20-319-010-0000 20-20-319-010-0000 20-20-310-0000 20-20-310-0000 20-20-310-0000 20-20-310-0000 20-20-310-0000 20-20-310-0000 20-20-310-0000 20-20-310-0000 20-20-31-0000 20-20-31-0000 20-20-31-0000 20-20-31-0000 20-20-31-0000 20-20-31-0000 20-20-31-0000 20-20-31-0000 20-20-31-0000 20-20-31-0000 20-20-31-0000 20-20-31-0000 20-20-31-0000 20-20-31-0000 20-20-31-0000 20-20-31-0000 20-20-31-0000 20-20-31-0000 20-20-31-0000 20-20-31-0000 20-20-31-0000 20-20-31-0000 20-20-31-0000 20-20-31-0000 20-20-31-0000 20-20-31-0000 20-20-31-0000 20-20-31-0000 20-20-31-0000 20-20-31-0000 20-20-31-0000 20-20-31-0000 20-20-31-0000 20-20-31-0000 20-20-31-0000 20-20-31-0000 20-20-31-0000 20-20-31-0000 20-20-31-0000 20-20-31-0000 20-20-31-0000 20-20-31-0000 20-20-31-0000 20-20-31-0000 20-20-31-0000 20-20-31-0000 20-20-31-0000 20-20-31-0000 20-20-31-0000 20-20-31-0000 20-20-31-0000 20-20-31-0000 20-20-31-0000 20-20-31-0000 20-20-31-0000 20-20-31-0000 20-20-31-0000 20-20-31-0000 20-20-31-0000 20-20-31-0000 20-20-31-0000 20-20-31-0000 20-20-31-0000 20-20-31-0000 20-31-00000 20-31-0000000000000000000000000000000000 | 1516 W 62ND ST 6156 S ADA ST 5788 S RACINE AVE 5616 S ASHLAND AVE 5650 S ASHLAND AVE 5650 S ASHLAND AVE 5829 S LOOMIS BLVD 1342 W 59TH ST 6154 S ABENDEEN ST 5900 S BISHOP ST 1325 W 59TH ST 6353 S ELIZABETH ST 6209 S ADA ST 5727 S ASHLAND AVE 5731 S ASHLAND ST 6201 S MARSHFIELD AVE 5750 S S GREEN ST 5750 S GREE | Owned by City | RS-3 RT-4 B1-1 B3-2 B3-2 M1-1 K1-1 RS-3 C1-1 C1-1 RS-3 RT-4 PD 1142 PD 1142 PD 1142 RS-3 RS-3 RS-3 RS-3 RS-3 RS-3 RS-3 RS-3 | 16 WEST ENGLEWOOD 16 ENGLEWOOD 16 ENGLEWOOD 16 ENGLEWOOD 16 ENGLEWOOD 16 WEST ENGLEWOOD 16 NEW CITY 16 NEW CITY 16 NEW CITY 16 ENGLEWOOD 16 ENGLEWOOD | Unverified | 11/10/1999 - 7/9/1999 - |
| 20-17-317-038-0000 20-17-320-047-0000 20-18-215-045-0000 20-18-215-042-0000 20-18-215-042-0000 20-18-215-042-0000 20-17-128-005-0000 20-17-128-005-0000 20-17-138-005-0000 20-17-303-0000 20-17-303-0000 20-17-303-0000 20-17-315-015-0000 20-17-315-015-0000 20-17-315-001-0000 20-17-315-001-0000 20-17-315-001-0000 20-17-315-001-0000 20-17-315-001-0000 20-17-315-001-0000 20-17-315-001-0000 20-17-315-001-0000 20-17-315-001-0000 20-17-315-001-0000 20-17-315-001-0000 20-17-315-001-0000 20-17-315-001-0000 20-17-315-001-0000 20-17-315-001-0000 20-17-315-001-0000 20-17-315-001-0000 20-17-315-001-0000 20-17-315-001-0000 20-17-315-001-0000 20-17-315-001-0000 20-17-315-001-0000 20-17-315-001-0000 20-17-315-001-0000 20-17-315-001-0000 20-20-309-011-0000 20-20-309-011-0000 20-20-309-011-0000 20-20-309-011-0000 20-20-309-011-0000 20-20-318-016-0000 20-20-318-016-0000 20-20-318-016-0000 20-20-318-016-0000 20-07-315-034-0000 20-07-315-034-0000 20-07-315-034-0000 20-07-315-034-0000 20-07-315-036-0000 20-07-315-036-0000 20-07-315-036-0000 20-07-315-036-0000 20-07-315-036-0000 20-07-315-036-0000 20-07-315-036-0000 20-07-315-036-0000 20-07-315-036-0000 20-17-323-005-0000 20-17-323-005-0000 20-17-323-005-0000 20-17-323-005-0000 20-17-323-005-0000 20-17-323-005-0000 20-17-323-005-0000 20-17-323-005-0000 20-17-323-005-0000 20-17-323-005-0000 20-17-323-005-0000 20-17-323-005-0000 20-17-323-005-0000 20-17-323-005-0000 20-17-323-005-0000 20-17-323-005-0000 20-17-323-005-0000 20-17-323-005-0000 20-17-323-005-0000 20-17-323-005-0000 20-17-323-005-0000 20-17-323-005-0000 20-17-323-005-0000 20-17-323-005-0000 20-17-323-005-0000 20-17-323-005-0000 20-17-323-005-0000 20-17-323-005-0000 20-17-323-005-0000 20-17-323-005-0000 20-17-323-005-0000 20-17-323-005-0000 20-17-323-005-0000 20-17-323-005-0000 20-17-323-005-0000 20-17-323-005-0000 20-17-323-005-0000 20-17-300-00000 20-17-300-00000 20-17-300-0000000000000000000000000000000 | 1516 W 62ND ST 6156 S ADA ST 5788 S RACINE AVE 5616 S ASHLAND AVE 5650 S ASHLAND AVE 5650 S ASHLAND AVE 5829 S LOOMIS BLVD 1342 W 59TH ST 6154 S ABERDEEN ST 5900 S BISHOP ST 1325 W 59TH ST 5841 S ADB ST 5635 S ELIZABETH ST 6209 S ADA ST 5727 S ASHLAND AVE 5731 S ASHLAND ST 6201 S MARSHFIELD AVE 5750 S GREEN ST 5750 S GREEN ST 1201 W 63RD ST 1201 W 63RD ST 1201 W 63RD ST 1201 W 63RD ST 1203 S WINCHESTER AVE 6716 S CARPENTER ST 6833 S JUSTINE ST 1223 W 63RD ST 6833 S JUSTINE ST 1223 W 63RD ST 6833 S MAY ST 6823 S MAY ST 6823 S MAY ST 6823 S MAY ST 6823 S MAY ST 6425 S ASHLAND AVE 1038 W 69TH ST 6539 S JUSTINE ST 1144 W MARQUETTE RD 6604 S JUSTINE ST 1415 S SEELEY AVE 5230 S ASHLAND AVE 5345 S WINCHESTER RVE 5345 S SPAULINA ST 810 W 60TH ST 807 W 61ST ST 807 W 61ST ST 807 W 61ST ST 807 S S HALSTED ST 905 S HALSTED ST 935 W 99TH ST | Owned by City | RS-3 RT-4 B1-1 B3-2 B3-2 M1-1 M1-1 RS-3 C1-1 C1-1 C1-1 RS-3 RT-4 PD 1142 PD 1142 RS-3 RS-3 RS-3 RS-3 RS-3 RS-3 RS-3 RS-3 | 16 WEST ENGLEWOOD 16 ENGLEWOOD 16 WEST ENGLEWOOD 16 ENGLEWOOD | Unverified | 11/10/1999 - 7/9/1999 - |
| 20-17-317-038-0000 20-17-327-047-0000 20-18-215-042-0000 20-18-215-042-0000 20-18-215-042-0000 20-18-215-042-0000 20-17-128-005-0000 20-17-128-015-0000 20-17-128-015-0000 20-17-30-0000 20-17-30-0000 20-17-30-0000 20-17-30-0000 20-17-315-001-0000 20-17-315-001-0000 20-17-315-001-0000 20-17-315-001-0000 20-17-315-001-0000 20-17-315-001-0000 20-17-315-001-0000 20-17-315-001-0000 20-17-315-001-0000 20-17-315-001-0000 20-17-315-001-0000 20-17-315-001-0000 20-17-315-001-0000 20-17-315-001-0000 20-17-315-001-0000 20-17-315-001-0000 20-17-315-001-0000 20-17-315-001-0000 20-20-107-002-0000 20-20-107-002-0000 20-20-20-20-0000 20-20-20-20-0000 20-20-20-20-0000 20-20-20-20-0000 20-20-20-20-0000 20-20-20-20-0000 20-20-20-30-0000 20-20-21-0000 20-20-21-0000 20-20-31-0000 20-20-31-0000 20-20-31-0000 20-20-31-0000 20-20-31-0000 20-20-31-0000 20-20-31-0000 20-20-31-0000 20-20-31-0000 20-20-31-0000 20-20-31-0000 20-20-31-0000 20-20-31-0000 20-20-31-0000 20-20-31-0000 20-20-31-0000 20-20-31-0000 20-20-31-0000 20-20-31-0000 20-20-31-0000 20-20-31-0000 20-20-31-0000 20-20-31-0000 20-20-31-0000 20-20-31-0000 20-20-31-0000 20-20-31-0000 20-20-31-0000 20-31-30-0000 20-31-30-0000 20-31-30-0000 20-31-30-0000 20-31-30-00000 20-31-30-00000 20-31-30-00000 20-31-30-00000 20-31-30-00000 20-31-30-0000000 20-31-30-00000000 20-31-30-0000000000 20-31-30-0000000000000000000000000000000 | 1516 W 62ND ST 6156 S ADA ST 5758 S RACINE AVE 5616 S ASHLAND AVE 5650 S ASHLAND AVE 5650 S ASHLAND AVE 5829 S LOOMIS BLVD 1342 W 59TH ST 6154 S ABERDEEN ST 5900 S BISHOP ST 1325 W 59TH ST 6541 S ADE ST 5757 S ASHLAND AVE 5731 S ASHLAND AVE 6731 S ASHLAND AVE 6735 S ASHLAND AVE 6735 S ASHLAND AVE 6735 S ASHLAND ST 6735 S ASHLAND ST 6735 S ASHLAND ST 5750 S GREEN ST 5760 S MORGAN ST 1201 W 63RD ST 1201 W 63RD ST 1201 W 63RD ST 1203 W 63RD ST 1203 W 63RD ST 6732 S WINCHESTER AVE 6716 S CARPENTER ST 6833 S JUSTINE ST 1223 W 63RD ST 6338 S RACINE AVE 6559 S MAY ST 6423 S ASHLAND AVE 1038 W 69TH ST 1043 S ASHLAND AVE 1038 W 69TH ST 1043 S ASHLAND AVE 10530 S JUSTINE ST 1144 W MARQUETTE RD 6604 S JUSTINE ST 1144 W MARQUETTE RD 6604 S JUSTINE ST 1145 S SEELEY AVE 5230 S ASHLAND AVE 5315 S PAULINA ST 810 W 60TH ST 807 W 61ST ST | Owned by City | RS-3 RT-4 B1-1 B3-2 B3-2 M1-1 M1-1 RS-3 C1-1 C1-1 C1-1 RS-3 RT-4 PD 1142 PD 1142 PD 1142 RS-3 RS-3 RS-3 RS-3 RS-3 RS-3 RS-3 RS-3 | 16 WEST ENGLEWOOD 16 ENGLEWOOD 16 ENGLEWOOD 16 ENGLEWOOD 16 WEST ENGLEWOOD 16 ENGLEWOOD 16 ENGLEWOOD 16 ENGLEWOOD 16 ENGLEWOOD 16 ENGLEWOOD 16 WEST ENGLEWOOD 16 ENGLEWOOD | Unverified | 11/10/1999 - 7/9/1999 |
| 20-17-317-038-0000 20-17-320-047-0000 20-18-215-045-0000 20-18-215-042-0000 20-18-215-042-0000 20-18-215-042-0000 20-17-128-005-0000 20-17-128-005-0000 20-17-138-005-0000 20-17-303-0000 20-17-303-0000 20-17-303-0000 20-17-315-015-0000 20-17-315-015-0000 20-17-315-001-0000 20-17-315-001-0000 20-17-315-001-0000 20-17-315-001-0000 20-17-315-001-0000 20-17-315-001-0000 20-17-315-001-0000 20-17-315-001-0000 20-17-315-001-0000 20-17-315-001-0000 20-17-315-001-0000 20-17-315-001-0000 20-17-315-001-0000 20-17-315-001-0000 20-17-315-001-0000 20-17-315-001-0000 20-17-315-001-0000 20-17-315-001-0000 20-17-315-001-0000 20-17-315-001-0000 20-17-315-001-0000 20-17-315-001-0000 20-17-315-001-0000 20-17-315-001-0000 20-17-315-001-0000 20-20-309-011-0000 20-20-309-011-0000 20-20-309-011-0000 20-20-309-011-0000 20-20-309-011-0000 20-20-318-016-0000 20-20-318-016-0000 20-20-318-016-0000 20-20-318-016-0000 20-07-315-034-0000 20-07-315-034-0000 20-07-315-034-0000 20-07-315-034-0000 20-07-315-036-0000 20-07-315-036-0000 20-07-315-036-0000 20-07-315-036-0000 20-07-315-036-0000 20-07-315-036-0000 20-07-315-036-0000 20-07-315-036-0000 20-07-315-036-0000 20-17-323-005-0000 20-17-323-005-0000 20-17-323-005-0000 20-17-323-005-0000 20-17-323-005-0000 20-17-323-005-0000 20-17-323-005-0000 20-17-323-005-0000 20-17-323-005-0000 20-17-323-005-0000 20-17-323-005-0000 20-17-323-005-0000 20-17-323-005-0000 20-17-323-005-0000 20-17-323-005-0000 20-17-323-005-0000 20-17-323-005-0000 20-17-323-005-0000 20-17-323-005-0000 20-17-323-005-0000 20-17-323-005-0000 20-17-323-005-0000 20-17-323-005-0000 20-17-323-005-0000 20-17-323-005-0000 20-17-323-005-0000 20-17-323-005-0000 20-17-323-005-0000 20-17-323-005-0000 20-17-323-005-0000 20-17-323-005-0000 20-17-323-005-0000 20-17-323-005-0000 20-17-323-005-0000 20-17-323-005-0000 20-17-323-005-0000 20-17-323-005-0000 20-17-300-00000 20-17-300-00000 20-17-300-0000000000000000000000000000000 | 1516 W 62ND ST 6156 S ADA ST 5788 S RACINE AVE 5616 S ASHLAND AVE 5650 S ASHLAND AVE 5650 S ASHLAND AVE 5829 S LOOMIS BLVD 1342 W 59TH ST 6154 S ABERDEEN ST 5900 S BISHOP ST 1325 W 59TH ST 5841 S ADB ST 5635 S ELIZABETH ST 6209 S ADA ST 5727 S ASHLAND AVE 5731 S ASHLAND ST 6201 S MARSHFIELD AVE 5750 S GREEN ST 5750 S GREEN ST 1201 W 63RD ST 1201 W 63RD ST 1201 W 63RD ST 1201 W 63RD ST 1203 S WINCHESTER AVE 6716 S CARPENTER ST 6833 S JUSTINE ST 1223 W 63RD ST 6833 S JUSTINE ST 1223 W 63RD ST 6833 S MAY ST 6823 S MAY ST 6823 S MAY ST 6823 S MAY ST 6823 S MAY ST 6425 S ASHLAND AVE 1038 W 69TH ST 6539 S JUSTINE ST 1144 W MARQUETTE RD 6604 S JUSTINE ST 1415 S SEELEY AVE 5230 S ASHLAND AVE 5345 S WINCHESTER RVE 5345 S SPAULINA ST 810 W 60TH ST 807 W 61ST ST 807 W 61ST ST 807 W 61ST ST 807 S S HALSTED ST 905 S HALSTED ST 935 W 99TH ST | Owned by City | RS-3 RT-4 B1-1 B3-2 B3-2 M1-1 M1-1 RS-3 C1-1 C1-1 C1-1 RS-3 RT-4 PD 1142 PD 1142 RS-3 RS-3 RS-3 RS-3 RS-3 RS-3 RS-3 RS-3 | 16 WEST ENGLEWOOD 16 ENGLEWOOD 16 WEST ENGLEWOOD 16 ENGLEWOOD | Unverified | 11/10/1999 - 7/9/1999 - |

| 20-16-300-016-0000 20-17-404-014-0000 | | | | | | |
|---------------------------------------------------------------------------------------------------------------------------------------------------------------------------------------------------------------------------------------------------------------------------------------------------------------------------------------------------------------------------------------------------------------------------------------------------------------------------------------------------------------------------------------------------------------------------------------------------------------------------------------------------------------------------------------------------------------------------------------------------------------------------------------------------------------------------------------------------------------------------------------------------------------------------------------------------------------------------------------------------------------------------------------------------------------|--------------------------------------------------------------------------------------------------------------------------------------------------------------------------------------------------------------------------------------------------------------------------------------------------------------------------------------------------------------------------------------------------------------------------------------------------------------------------------------------------------------------------------------------------------------------------------------------------------------------------------------------------------------------------------------------------------------------------------------------------------------------------------------------------------------------------------------------------------------------------------------------------------------------------------------------------------------------------------------------------------------------------------------------------------------------------------------------------------------------------------------------------------------------------------------------------------------------------------------------------------------------------------------------------------------------------------------------------------------------------------------------------------------------------------------------------------------------------------------------------------------------------------------------------------------------------------------------------------------------------------------------------------------------------------------------------------------------------------------------------------------------------------------------------------------------------------------------------------------------------------------------------------------------------------------------------------------------------------------------------------------------------------------------------------------------------------------------------------------------------------|---------------------------------------------------------------------------------------------------------------------------------------------------------------------------------------------------------------------------------------------------------------------------------------------------------------------------------------------------------------------------------------------------------------------------------------------------------------------------------------------------------------------------------------------------------------------------------------------------------------------------------------------------------------------------------------------------------------------------------------------------------------------------------------------------------------------------------------------------------------------------------------------------------------------------------------------------------------------------------------------------------------------------------------------------------------------------------------------------------------------------------------------------------------------------------------------|----------------------------------------------------------------------------------------------------------------------------------------------|---------------------------------------------------------------------------------------------------------------------------------------------------------------------------------------------------------------------------------------------------------------------------------------------------------------------------------------------------------------------------------------------------------------------------------------------------------------------------------------------------------------------------------------------------------------------------------------------------------------------------------------------------------------------------------------------------------------------------------------------------------------------------------------------------------------------------------------------------------------------------------------------------------------------------------------------------------------------------------------------------------------------------------------------------------------------------------------------------------------------------------------------------------------------------------------------------------------------------------------------|---------------------------------------------------------------------------------------------------------------------------------------------------------------------------------------------------------------------------------------------------------------------------------------------------------------------------------------------------------------------------------------------------------------------------------------------------------------------------------------------------------------------------------------------------------------------------------------------------------------------------------------------------------------------------------------------------------------------------------------------------------------------------------------------------------------------------------------------------------------------------------------------------------------------------------------------------------------------------------------------------------------------------------------------------------------------------------------------------------------------------------------------------------------------------------------------------------------------------------------------------------------------------------------------------------------------------------------------------------------------------------------------------------------------------------------------------------------------------------------------------------------------------------------------------------------------------------------------------------------------------------------------------------------------------------------------------------------------------------------------------------------------------------------------------------------------------------------------------------------------------------------------------------------------------------|---------------------------|
| | 5943 S HALSTED ST | Owned by City - | B2-2 | 16 ENGLEWOOD | Unverified | |
| | 5929 S MORGAN ST | Owned by City - | RS-3 | 16 ENGLEWOOD | Unverified | |
| 20-20-213-015-0000 | 6447 S SANGAMON ST | Owned by City - | RT-4 | 16 ENGLEWOOD | Unverified | |
| 20-17-423-057-0000 | 806 W 63RD ST | Owned by City - | PD 1227 | 16 ENGLEWOOD | Unverified | |
| 20-17-423-049-0000 | 6132 S HALSTED ST | Owned by City - | B2-2 | 16 ENGLEWOOD | Unverified | |
| 20-16-315-101-0000 | 751 W 61ST ST | Owned by City - | B2-2 | 16 ENGLEWOOD | Unverified | |
| 20-16-315-097-0000 | 751 W 61ST ST | | B2-2 | 16 ENGLEWOOD | Unverified | |
| | | Owned by City - | | | | - |
| 20-16-315-094-0000 | 751 W 61ST ST | Owned by City - | B2-2 | 16 ENGLEWOOD | Unverified | - |
| 20-17-414-042-0000 | 6050 S GREEN ST | Owned by City - | RS-3 | 16 ENGLEWOOD | Unverified | - |
| 20-16-308-010-0000 | 735 W 60TH PL | Owned by City - | RS-3 | 16 ENGLEWOOD | Unverified | - |
| 20-17-425-033-0000 | 6242 S ABERDEEN ST | Owned by City - | RS-3 | 16 ENGLEWOOD | Partially Verified | 4/9/1975 - |
| 20-17-106-026-0000 | 5530 S ELIZABETH ST | Owned by City - | RS-3 | 16 WEST ENGLEWOOD | Partially Verified | 10/1/1973 - |
| 20-17-410-016-0000 | 6043 S ABERDEEN ST | Owned by City - | RS-3 | 16 ENGLEWOOD | Verified | 7/6/2006 - |
| 20-16-315-093-0000 | 751 W 61ST ST | Owned by City - | B2-2 | 16 ENGLEWOOD | Verified | 8/8/2006 - |
| 20-07-423-031-0000 | 5316 S ASHLAND AVE | Owned by City - | C1-2 | 16 NEW CITY | Verified | 12/27/1999 - |
| 20-17-116-015-0000 | 5743 S ASHLAND AVE | Owned by City - | PD 1142 | 16 WEST ENGLEWOOD | Verified | 4/17/2002 - |
| 20-17-414-013-0000 | | | RS-3 | | | 4/17/2002 |
| | 6031 S PEORIA ST | Owned by City - | | 16 ENGLEWOOD | Partially Verified | - |
| 20-16-307-032-0000 | 6016 S UNION AVE | Owned by City - | RS-3 | 16 ENGLEWOOD | Partially Verified | |
| 20-07-431-002-0000 | 5403 S MARSHFIELD AVE | Owned by City - | RS-3 | 16 NEW CITY | Verified | 2/13/1983 - |
| 20-16-321-050-0000 | 625 W 62ND ST | Owned by City - | RS-3 | 16 ENGLEWOOD | Partially Verified | - |
| 20-16-321-055-0000 | 608 W 62ND ST | Owned by City - | RS-3 | 16 ENGLEWOOD | Partially Verified | - |
| 20-16-318-020-0000 | 725 W 61ST PL | Owned by City - | RS-3 | 16 ENGLEWOOD | Partially Verified | |
| 20-17-423-048-0000 | 6130 S HALSTED ST | Owned by City - | B2-2 | 16 ENGLEWOOD | Partially Verified | - |
| 20-16-308-007-0000 | 741 W 60TH PL | Owned by City - | RS-3 | 16 ENGLEWOOD | Partially Verified | - |
| 20-17-406-032-0000 | 5922 S GREEN ST | Owned by City - | RS-3 | 16 ENGLEWOOD | Partially Verified | |
| 20-17-423-013-0000 | 6137 S GREEN ST | Owned by City - | C1-2 | 16 ENGLEWOOD | Partially Verified | |
| 20-07-412-004-0000 | 5209 S WOOD ST | Owned by City - | RS-3 | 16 NEW CITY | Verified | 2/18/2004 - |
| 20-17-117-006-0000 | | | RS-3 | | Verified | |
| | 5715 S JUSTINE ST | Owned by City - | | 16 WEST ENGLEWOOD | | 10/8/1997 - |
| 20-17-305-003-0000 | 1319 W 59TH ST | Owned by City - | C1-1 | 16 WEST ENGLEWOOD | Unverified | - |
| 20-17-102-035-0000 | 1459 W GARFIELD BLVD | Owned by City - | RT-4 | 16 WEST ENGLEWOOD | Unverified | - |
| 20-17-102-037-0000 | 5519 S LAFLIN ST | Owned by City - | RS-3 | 16 WEST ENGLEWOOD | Unverified | - |
| 20-17-103-012-0000 | 5525 S BISHOP ST | Owned by City - | RS-3 | 16 WEST ENGLEWOOD | Unverified | |
| 20-17-103-027-0000 | 5532 S LOOMIS BLVD | Owned by City - | RS-3 | 16 WEST ENGLEWOOD | Unverified | = = |
| 20-17-408-034-0000 | 6036 S MAY ST | Owned by City - | RS-3 | 16 ENGLEWOOD | Unverified | |
| 20-17-308-041-0000 | 1538 W 61ST ST | Owned by City - | RS-3 | 16 WEST ENGLEWOOD | Unverified | |
| 20-17-129-020-0000 | 1310 W 59TH ST | Owned by City - | M1-1 | 16 WEST ENGLEWOOD | Unverified | |
| 20-17-129-020-0000 | 5545 S RACINE AVE | | B3-2 | 16 ENGLEWOOD | Unverified | |
| 20-17-425-030-0000 | 6236 S ABERDEEN ST | | | | Unverified | |
| | | Owned by City - | RS-3 | 16 ENGLEWOOD | | - |
| 20-17-426-018-0000 | 6200 S CARPENTER ST | Owned by City - | RS-3 | 16 ENGLEWOOD | Unverified | - |
| 20-17-426-019-0000 | 6202 S CARPENTER ST | Owned by City - | RS-3 | 16 ENGLEWOOD | Unverified | - |
| 20-17-116-007-0000 | 5721 S ASHLAND AVE | Owned by City - | PD 1142 | 16 WEST ENGLEWOOD | Unverified | - |
| 20-17-116-008-0000 | 5727 S ASHLAND AVE | Owned by City - | PD 1142 | 16 WEST ENGLEWOOD | Unverified | - |
| 20-17-400-046-0000 | 5958 S MAY ST | Owned by City - | RS-3 | 16 ENGLEWOOD | Unverified | = = |
| 20-18-214-035-0000 | 5630 S MARSHFIELD AVE | Owned by City - | RS-3 | 16 WEST ENGLEWOOD | Unverified | - |
| 20-18-215-015-0000 | 5637 S MARSHFIELD AVE | Owned by City - | RS-3 | 16 WEST ENGLEWOOD | Unverified | _ |
| 20-17-402-023-0000 | 5945 S ABERDEEN ST | Owned by City - | RS-3 | 16 ENGLEWOOD | Unverified | |
| 20-17-116-014-0000 | 5741 S ASHLAND AVE | | PD 1142 | 16 WEST ENGLEWOOD | Unverified | |
| | | Owned by City - | | | | |
| 20-17-122-016-0000 | 5741 S THROOP ST | Owned by City - | RS-3 | 16 WEST ENGLEWOOD | Unverified | - |
| 20-07-418-015-0000 | 5339 S WOLCOTT AVE | Owned by City - | RS-3 | 16 NEW CITY | Unverified | - |
| 20-07-422-041-0000 | 5344 S MARSHFIELD AVE | Owned by City - | RS-3 | 16 NEW CITY | Unverified | - |
| 20-07-423-004-0000 | 5309 S MARSHFIELD AVE | Owned by City - | RS-3 | 16 NEW CITY | Unverified | - |
| 20-07-409-020-0000 | 5249 S WINCHESTER AVE | Owned by City - | RS-3 | 16 NEW CITY | Unverified | - |
| 20-07-410-022-0000 | 5259 S WOLCOTT AVE | Owned by City - | RS-3 | 16 NEW CITY | Unverified | - |
| 20-17-220-002-0000 | 5705 S MORGAN ST | Owned by City - | RS-3 | 16 ENGLEWOOD | Unverified | - |
| 20-17-225-030-0000 | 1102 W 59TH ST | Owned by City - | RS-3 | 16 ENGLEWOOD | Unverified | _ |
| 20-17-226-038-0000 | 1040 W 59TH ST | Owned by City - | B3-1 | 16 ENGLEWOOD | Unverified | |
| 20-08-316-018-0000 | 5410 S JUSTINE ST | Owned by City - | RS-3 | 16 NEW CITY | Unverified | |
| | 6743 S RACINE AVE | | | 16 ENGLEWOOD | | |
| 20-20-400-018-0000 20-20-209-002-0000 | | Owned by City - | RS-3 | | Unverified | - |
| | 6407 S MAY ST | Owned by City - | RS-3 | 16 ENGLEWOOD | Unverified | - |
| 20-19-406-018-0000 | 6739 S PAULINA ST | Owned by City - | RS-3 | 16 WEST ENGLEWOOD | Unverified | - |
| 20-20-107-004-0000 | | | | | | |
| | 1219 W 63RD ST | Owned by City - | C1-2 | 16 WEST ENGLEWOOD | Unverified | |
| 20-20-109-008-0000 | 6419 S JUSTINE ST | | RS-3 | 16 WEST ENGLEWOOD | Unverified Unverified | - - |
| 20-20-109-008-0000 20-20-115-036-0000 | | Owned by City - | | | Unverified | |
| | 6419 S JUSTINE ST | Owned by City - Owned by City - | RS-3 | 16 WEST ENGLEWOOD | Unverified Unverified | |
| 20-20-115-036-0000 | 6419 S JUSTINE ST 6530 S LOOMIS BLVD | Owned by City - Owned by City - Owned by City - Owned by City - | RS-3 RT-4 | 16 WEST ENGLEWOOD 16 WEST ENGLEWOOD | Unverified Unverified Unverified | |
| 20-20-115-036-0000 20-20-117-002-0000 20-20-202-040-0000 | 6419 S JUSTINE ST 6530 S LOOMIS BLVD 6603 S JUSTINE ST 6323 S ABERDEEN ST | Owned by City - | RS-3 RT-4 RS-3 RS-3 | 16 WEST ENGLEWOOD 16 WEST ENGLEWOOD 16 WEST ENGLEWOOD 16 ENGLEWOOD | Unverified Unverified Unverified Unverified Unverified | |
| 20-20-115-036-0000 20-20-117-002-0000 20-20-202-040-0000 20-20-116-031-0000 | 6419 S JUSTINE ST 6530 S LOOMIS BLVD 6603 S JUSTINE ST 6323 S ABERDEEN ST 6640 S JUSTINE ST | Owned by City - | RS-3 RT-4 RS-3 RS-3 RS-3 | 16 WEST ENGLEWOOD 16 WEST ENGLEWOOD 16 WEST ENGLEWOOD 16 ENGLEWOOD 16 WEST ENGLEWOOD | Unverified Unverified Unverified Unverified Unverified Verified | |
| 20-20-115-036-0000 20-20-117-002-0000 20-20-202-040-0000 20-20-116-031-0000 20-19-207-002-0000 | 6419 S JUSTINE ST 6530 S LOOMIS BLVD 6603 S JUSTINE ST 6323 S ABERDEEN ST 6640 S JUSTINE ST 1607 W 63RD ST | Owned by City - | RS-3 RT-4 RS-3 RS-3 RS-3 C1-2 | 16 WEST ENGLEWOOD 16 WEST ENGLEWOOD 16 WEST ENGLEWOOD 16 ENGLEWOOD 16 WEST ENGLEWOOD 16 WEST ENGLEWOOD | Unverified Unverified Unverified Unverified Unverified Verified Verified | 4/30/2018 - 6/4/1967 - |
| 20-20-115-036-0000 20-20-117-002-0000 20-20-202-040-0000 20-20-116-031-0000 20-19-207-002-0000 20-17-130-024-0000 | 6419 S JUSTINE ST 6530 S LOOMIS BLVD 6603 S JUSTINE ST 6323 S ABERDEEN ST 6640 S JUSTINE ST 1607 W 63RD ST 5830 S ELIZABETH ST | Owned by City | RS-3 RT-4 RS-3 RS-3 RS-3 C1-2 M1-1 | 16 WEST ENGLEWOOD | Unverified Unverified Unverified Unverified Unverified Verified Verified Unverified | |
| 20-20-115-036-0000 20-20-117-002-0000 20-20-2020-400-0000 20-20-116-031-0000 20-19-207-002-0000 20-17-130-024-0000 20-20-402-007-0000 | 6419 S JUSTINE ST 6530 S LOOMIS BLVD 6603 S JUSTINE ST 6323 S ABERDEEN ST 6640 S JUSTINE ST 1607 W 63RD ST 5830 S EULZABETH ST 6719 S ABERDEEN ST | Owned by City | RS-3 RT-4 RS-3 RS-3 RS-3 C1-2 M1-1 RS-3 | 16 WEST ENGLEWOOD 16 WEST ENGLEWOOD 16 WEST ENGLEWOOD 16 ENGLEWOOD 16 WEST ENGLEWOOD 16 WEST ENGLEWOOD 16 WEST ENGLEWOOD 16 ENGLEWOOD | Unverified Unverified Unverified Unverified Unverified Verified Verified Unverified Unverified | |
| 20-20-115-036-0000 20-20-117-002-0000 20-20-202-040-0000 20-20-116-031-0000 20-19-207-002-0000 20-17-130-024-0000 20-20-402-007-0000 20-20-402-007-0000 | 6419 S JUSTINE ST 6530 S LOOMIS BLVD 6603 S JUSTINE ST 6323 S ABERDEEN ST 6640 S JUSTINE ST 1607 W 63RD ST 5830 S EUZABETH ST 6719 S ABERDEEN ST 6452 S BISHOP ST | Owned by City | RS-3 RT-4 RS-3 RS-3 RS-3 C1-2 M1-1 RS-3 RS-3 | 16 WEST ENGLEWOOD 16 WEST ENGLEWOOD 16 ENGLEWOOD 16 ENGLEWOOD 16 WEST ENGLEWOOD 16 WEST ENGLEWOOD 16 WEST ENGLEWOOD 16 ENGLEWOOD 16 ENGLEWOOD 16 ENGLEWOOD 16 WEST ENGLEWOOD | Unverified Unverified Unverified Unverified Verified Verified Verified Unverified Unverified Unverified Unverified | |
| 20-20-115-036-0000 20-20-117-002-0000 20-20-20-040-0000 20-20-116-031-0000 20-19-207-002-0000 20-17-130-024-0000 20-20-402-007-0000 20-20-110-044-0000 20-07-412-008-0000 | 6419 S JUSTINE ST 6530 S LOOMIS BLVD 6603 S JUSTINE ST 6323 S ABERDEEN ST 6640 S JUSTINE ST 1607 W 63RD ST 5830 S ELIZABETH ST 6719 S ABERDEEN ST 6452 S BISHOP ST 5219 S WOOD ST | Owned by City | RS-3 RT-4 RS-3 RS-3 RS-3 C1-2 M1-1 RS-3 RS-3 RS-3 | 16 WEST ENGLEWOOD 16 WEST ENGLEWOOD 16 WEST ENGLEWOOD 16 ENGLEWOOD 16 WEST ENGLEWOOD 16 WEST ENGLEWOOD 16 WEST ENGLEWOOD 16 ENGLEWOOD 16 ENGLEWOOD 16 OKST ENGLEWOOD 16 WEST ENGLEWOOD | Unverified Unverified Unverified Unverified Unverified Verified Verified Unverified Unverified Unverified Unverified Unverified Unverified Unverified Unverified | |
| 20-20-115-036-0000 20-20-117-002-0000 20-20-20-040-0000 20-20-116-031-0000 20-19-207-002-0000 20-11-130-024-0000 20-20-402-007-0000 20-20-110-044-0000 20-07-412-008-0000 20-17-213-024-0000 | 6419 S JUSTINE ST 6530 S LOOMIS BLVD 6603 S JUSTINE ST 6323 S ABERDEEN ST 6640 S JUSTINE ST 1607 W 63RD ST 5830 S EUZABETH ST 6719 S ABERDEEN ST 6452 S BISHOP ST 5219 S WOOD ST 5624 S PEORIA ST | Owned by City | RS-3 RT-4 RS-3 RS-3 RS-3 C1-2 M1-1 RS-3 RS-3 RS-3 | 16 WEST ENGLEWOOD 16 WEST ENGLEWOOD 16 WEST ENGLEWOOD 16 ENGLEWOOD 16 WEST ENGLEWOOD 16 WEST ENGLEWOOD 16 WEST ENGLEWOOD 16 ENGLEWOOD 16 ENGLEWOOD 16 ENGLEWOOD 16 ENGLEWOOD 16 NEST ENGLEWOOD 16 NEW CITY 16 ENGLEWOOD | Unverified Unverified Unverified Unverified Unverified Verified Verified Verified Unverified Unverified Unverified Unverified Unverified Unverified Unverified Partially Verified | |
| 20-20-115-036-0000 20-20-117-002-0000 20-20-20-20-400-0000 20-20-20-20-400-0000 20-17-130-024-0000 20-17-130-024-0000 20-20-412-008-0000 20-07-412-008-0000 20-17-213-024-0000 20-17-301-002-0000 | 6419 S JUSTINE ST 6530 S LOOMIS BLVD 6603 S JUSTINE ST 6323 S ABERDEEN ST 6640 S JUSTINE ST 1607 W 63RD ST 5830 S ELIZABETH ST 6719 S ABERDEEN ST 6452 S BISHOP ST 5219 S WOOD ST 5624 S PEORIA ST 1523 W 59TH ST | Owned by City | RS-3 RT-4 RS-3 RS-3 RS-3 C1-2 M1-1 RS-3 RS-3 RS-3 RS-3 RS-3 | 16 WEST ENGLEWOOD 16 WEST ENGLEWOOD 16 ENGLEWOOD 16 ENGLEWOOD 16 WEST ENGLEWOOD 16 WEST ENGLEWOOD 16 WEST ENGLEWOOD 16 ENGLEWOOD 16 ENGLEWOOD 16 ENGLEWOOD 16 WEST ENGLEWOOD 16 OF TENGLEWOOD 16 OF TENGLEWOOD 16 OF TENGLEWOOD 16 OF TENGLEWOOD 16 WEST ENGLEWOOD 16 WEST ENGLEWOOD | Unverified Unverified Unverified Unverified Unverified Verified Verified Verified Unverified Unverified Unverified Unverified Unverified Partially Verified Partially Verified | |
| 20-20-115-036-0000 20-20-117-002-0000 20-20-20-040-0000 20-20-116-031-0000 20-19-207-002-0000 20-17-130-024-0000 20-20-402-007-0000 20-20-110-044-0000 20-07-412-008-0000 20-17-213-024-0000 20-17-301-002-00000 20-07-423-035-0000 | 6419 S JUSTINE ST 6530 S LOOMIS BLVD 6603 S JUSTINE ST 6323 S ABERDEEN ST 6640 S JUSTINE ST 1607 W 63RD ST 5830 S ELIZABETH ST 6719 S ABERDEEN ST 6452 S BISHOP ST 5219 S WOOD ST 5624 S PEORIA ST 1523 W 59TH ST 5314 S ASHLAND AVE | Owned by City | RS-3 RT-4 RS-3 RS-3 C1-2 M1-1 RS-3 RS-3 RS-3 RS-3 RS-3 | 16 WEST ENGLEWOOD 16 WEST ENGLEWOOD 16 WEST ENGLEWOOD 16 ENGLEWOOD 16 WEST ENGLEWOOD 16 WEST ENGLEWOOD 16 WEST ENGLEWOOD 16 ENGLEWOOD 16 ENGLEWOOD 16 WEST ENGLEWOOD 16 NEW CITY 16 ENGLEWOOD 16 WEST ENGLEWOOD 16 NEW CITY | Unverified Unverified Unverified Unverified Unverified Verified Verified Unverified Partially Verified Unverified | |
| 20-20-115-036-0000 20-20-117-002-0000 20-20-20-040-0000 20-20-116-031-0000 20-19-207-002-0000 20-11-130-024-0000 20-20-402-007-0000 20-20-110-044-0000 20-07-412-008-0000 20-17-301-002-0000 20-17-301-002-0000 20-07-423-035-0000 20-07-423-035-0000 20-20-203-020-0000 | 6419 S JUSTINE ST 6530 S LOOMIS BLVD 6603 S JUSTINE ST 6323 S ABERDEEN ST 6640 S JUSTINE ST 1607 W 63RD ST 5830 S EILZABETH ST 6719 S ABERDEEN ST 6452 S BISHOP ST 5219 S WOOD ST 5624 S PEORIA ST 1523 W 59TH ST 5314 S ASALLAND AVE 6347 S CARPENTER ST | Owned by City | RS-3 RT-4 RS-3 RS-3 C1-2 M1-1 RS-3 RS-3 RS-3 RS-3 RS-3 RS-3 | 16 WEST ENGLEWOOD 16 WEST ENGLEWOOD 16 WEST ENGLEWOOD 16 ENGLEWOOD 16 WEST ENGLEWOOD 16 WEST ENGLEWOOD 16 WEST ENGLEWOOD 16 ENGLEWOOD 16 WEST ENGLEWOOD 16 WEST ENGLEWOOD 16 WEST ENGLEWOOD 16 WEST ENGLEWOOD 16 NEW CITY 16 ENGLEWOOD 16 WEST ENGLEWOOD 16 WEST ENGLEWOOD 16 WEST ENGLEWOOD 16 MEST ENGLEWOOD 16 NEW CITY 16 ENGLEWOOD | Unverified Unverified Unverified Unverified Unverified Verified Verified Verified Unverified Unverified Unverified Unverified Unverified Unverified Partially Verified Partially Verified Partially Verified Partially Verified | |
| 20-20-115-036-0000 20-20-117-002-0000 20-20-20-040-0000 20-20-116-031-0000 20-19-207-002-0000 20-17-130-024-0000 20-20-402-007-0000 20-20-110-044-0000 20-07-412-008-0000 20-17-213-024-0000 20-17-301-002-00000 20-07-423-035-0000 | 6419 S JUSTINE ST 6530 S LOOMIS BLVD 6603 S JUSTINE ST 6323 S ABERDEEN ST 6640 S JUSTINE ST 1607 W 63RD ST 5830 S ELIZABETH ST 6719 S ABERDEEN ST 6452 S BISHOP ST 5219 S WOOD ST 5624 S PEORIA ST 1523 W 59TH ST 5314 S ASHLAND AVE | Owned by City | RS-3 RT-4 RS-3 RS-3 C1-2 M1-1 RS-3 RS-3 RS-3 RS-3 RS-3 | 16 WEST ENGLEWOOD 16 WEST ENGLEWOOD 16 WEST ENGLEWOOD 16 ENGLEWOOD 16 WEST ENGLEWOOD 16 WEST ENGLEWOOD 16 WEST ENGLEWOOD 16 ENGLEWOOD 16 ENGLEWOOD 16 WEST ENGLEWOOD 16 NEW CITY 16 ENGLEWOOD 16 WEST ENGLEWOOD 16 NEW CITY | Unverified Unverified Unverified Unverified Unverified Verified Verified Unverified Partially Verified Unverified | |
| 20-20-115-036-0000 20-20-117-002-0000 20-20-20-040-0000 20-20-116-031-0000 20-19-207-002-0000 20-11-130-024-0000 20-20-402-007-0000 20-20-110-044-0000 20-07-412-008-0000 20-17-301-002-0000 20-17-301-002-0000 20-07-423-035-0000 20-07-423-035-0000 20-20-203-020-0000 | 6419 S JUSTINE ST 6530 S LOOMIS BLVD 6603 S JUSTINE ST 6323 S ABERDEEN ST 6640 S JUSTINE ST 1607 W 63RD ST 5830 S EILZABETH ST 6719 S ABERDEEN ST 6452 S BISHOP ST 5219 S WOOD ST 5624 S PEORIA ST 1523 W 59TH ST 5314 S ASALLAND AVE 6347 S CARPENTER ST | Owned by City | RS-3 RT-4 RS-3 RS-3 C1-2 M1-1 RS-3 RS-3 RS-3 RS-3 RS-3 RS-3 | 16 WEST ENGLEWOOD 16 WEST ENGLEWOOD 16 WEST ENGLEWOOD 16 ENGLEWOOD 16 WEST ENGLEWOOD 16 WEST ENGLEWOOD 16 WEST ENGLEWOOD 16 ENGLEWOOD 16 WEST ENGLEWOOD 16 WEST ENGLEWOOD 16 WEST ENGLEWOOD 16 WEST ENGLEWOOD 16 NEW CITY 16 ENGLEWOOD 16 WEST ENGLEWOOD 16 WEST ENGLEWOOD 16 WEST ENGLEWOOD 16 MEST ENGLEWOOD 16 NEW CITY 16 ENGLEWOOD | Unverified Unverified Unverified Unverified Unverified Verified Verified Verified Unverified Unverified Unverified Unverified Unverified Unverified Partially Verified Partially Verified Partially Verified Partially Verified | |
| 20-20-115-036-0000 20-20-117-002-0000 20-20-20-20-0000 20-116-031-0000 20-19-207-002-0000 20-17-130-024-0000 20-20-402-007-0000 20-20-110-044-0000 20-07-412-008-0000 20-17-213-024-0000 20-17-301-002-0000 20-07-423-035-0000 20-20-20-30-20-0000 20-17-329-037-0000 | 6419 S JUSTINE ST 6530 S LOOMIS BLVD 6603 S JUSTINE ST 6323 S ABERDEEN ST 6640 S JUSTINE ST 1607 W 63RD ST 5830 S ELIZABETH ST 6719 S ABERDEEN ST 6452 S BISHOP ST 5219 S WOOD ST 5624 S PEORIA ST 1523 W 59TH ST 5314 S ASHLAND AVE 6347 S CARPENTER ST 1324 W 63RD ST | Owned by City | RS-3 RT-4 RS-3 RS-3 RS-3 C1-2 M1-1 RS-3 RS-3 RS-3 RS-3 RS-3 C1-2 | 16 WEST ENGLEWOOD 16 WEST ENGLEWOOD 16 WEST ENGLEWOOD 16 ENGLEWOOD 16 WEST ENGLEWOOD 16 WEST ENGLEWOOD 16 WEST ENGLEWOOD 16 WEST ENGLEWOOD 16 ENGLEWOOD 16 NEW CITY 16 ENGLEWOOD 16 NEST ENGLEWOOD | Unverified Unverified Unverified Unverified Unverified Verified Verified Verified Unverified Unverified Unverified Unverified Unverified Unverified Unverified Unverified Partially Verified Partially Verified Unverified Unverified Unverified Unverified | 6/4/1967 |
| 20-20-115-036-0000 20-20-117-002-0000 20-20-20-040-0000 20-20-116-031-0000 20-19-207-002-0000 20-11-030-004-0000 20-20-402-007-0000 20-20-110-044-0000 20-07-412-008-0000 20-17-301-002-0000 20-17-301-002-0000 20-17-302-0000 20-17-332-0000 20-17-332-0000 20-17-332-0000 20-20-201-0000 20-17-332-0000 20-20-201-0000 20-20-201-0000 20-20-201-00000 20-20-201-00000 | 6419 S JUSTINE ST 6530 S LOOMIS BLVD 6603 S JUSTINE ST 6323 S ABERDEEN ST 6640 S JUSTINE ST 1607 W 63RD ST 5830 S ELIZABETH ST 6719 S ABERDEEN ST 6452 S BISHOP ST 5219 S WOOD ST 5624 S PEORIA ST 1523 W 59TH ST 5314 S ASHLAND AVE 6347 S CARPENTER ST 1324 W 63RD ST 1101 W 63RD ST 6428 S MORGAN ST | Owned by City | RS-3 RT-4 RS-3 RS-3 RS-3 C1-2 M1-1 RS-3 RS-3 RS-3 RS-3 C1-2 RS-3 C1-2 RS-3 C1-2 RS-3 | 16 WEST ENGLEWOOD 16 WEST ENGLEWOOD 16 WEST ENGLEWOOD 16 ENGLEWOOD 16 WEST ENGLEWOOD 16 WEST ENGLEWOOD 16 ENGLEWOOD 16 ENGLEWOOD 16 WEST ENGLEWOOD 16 TO WEST ENGLEWOOD 16 WEST ENGLEWOOD 16 WEST ENGLEWOOD 16 WEST ENGLEWOOD 16 ENGLEWOOD 16 ENGLEWOOD 16 ENGLEWOOD 16 ENGLEWOOD | Unverified Unverified Unverified Unverified Unverified Verified Verified Verified Unverified Unverified Unverified Unverified Unverified Unverified Partially Verified Partially Verified Partially Verified Unverified | 6/4/1967 |
| 20-20-115-036-0000 20-20-117-002-0000 20-20-20-20-0000 20-116-031-0000 20-119-207-002-0000 20-11-130-024-0000 20-20-110-044-0000 20-07-412-008-0000 20-17-213-024-0000 20-17-213-024-0000 20-17-23-024-0000 20-17-301-002-0000 20-17-301-002-0000 20-17-301-009-0000 20-20-201-009-0000 20-20-201-009-0000 20-20-201-009-0000 20-20-11-033-0000 20-20-11-033-0000 | 6419 S JUSTINE ST 6530 S LOOMIS BLVD 6603 S JUSTINE ST 6323 S ABERDEEN ST 6640 S JUSTINE ST 1607 W 63RD ST 5830 S ELIZABETH ST 6719 S ABERDEEN ST 6452 S BISHOP ST 5219 S WOOD ST 5624 S PEORIA ST 1523 W 59TH ST 5314 S ASHLAND AVE 6347 S CARPENTER ST 1324 W 63RD ST 1101 W 63RD ST 6428 S MORGAN ST 5759 S MAY ST | Owned by City | RS-3 RT-4 RS-3 RS-3 C1-2 M1-1 RS-3 RS-3 RS-3 RS-3 C1-2 RS-3 RS-3 RS-3 RS-3 RS-3 | 16 WEST ENGLEWOOD 16 WEST ENGLEWOOD 16 WEST ENGLEWOOD 16 ENGLEWOOD 16 WEST ENGLEWOOD 16 WEST ENGLEWOOD 16 WEST ENGLEWOOD 16 WEST ENGLEWOOD 16 MEST ENGLEWOOD 16 NEW CITY 16 ENGLEWOOD 16 NEW CITY 16 ENGLEWOOD 16 NEW CITY 16 ENGLEWOOD 16 TENGLEWOOD 16 ENGLEWOOD | Unverified Unverified Unverified Unverified Unverified Verified Verified Verified Verified Unverified Unverified Unverified Unverified Unverified Unverified Partially Verified Partially Verified Unverified Partially Verified Unverified Partially Verified Unverified Unverified Unverified Unverified Unverified | 6/4/1967 |
| 20-20-115-036-0000 20-20-117-002-0000 20-20-200-00000 20-20-116-031-0000 20-19-207-002-0000 20-17-130-024-0000 20-20-402-007-0000 20-20-110-044-0000 20-17-213-024-0000 20-17-213-024-0000 20-17-213-024-0000 20-17-301-002-0000 20-17-301-002-0000 20-17-329-037-0000 20-20-203-020-0000 20-20-201-039-0000 20-20-211-033-0000 20-17-217-026-0000 20-17-217-026-0000 | 6419 S JUSTINE ST 6530 S LOOMIS BLVD 6603 S JUSTINE ST 6323 S ABERDEEN ST 6640 S JUSTINE ST 1607 W 63RD ST 5830 S ELIZABETH ST 6719 S ABERDEEN ST 6452 S BISHOP ST 5219 S WOOD ST 5624 S PEORIA ST 1523 W 59TH ST 5314 S ASHLAND AVE 6347 S CARPENTER ST 1324 W 63RD ST 1101 W 63RD ST 1428 S MORGAN ST 5759 S MAY ST 5937 S ABERDEEN ST | Owned by City | RS-3 RT-4 RS-3 RS-3 RS-3 C1-2 M1-1 RS-3 RS-3 RS-3 RS-3 C1-2 RS-3 C1-2 RS-3 C1-2 RS-3 RS-3 | 16 WEST ENGLEWOOD 16 WEST ENGLEWOOD 16 WEST ENGLEWOOD 16 ENGLEWOOD 16 WEST ENGLEWOOD 16 WEST ENGLEWOOD 16 WEST ENGLEWOOD 16 ENGLEWOOD 16 ENGLEWOOD 16 ENGLEWOOD 16 NEW CITY 16 ENGLEWOOD 16 TO SENGLEWOOD 16 ENGLEWOOD 16 ENGLEWOOD 16 ENGLEWOOD 16 ENGLEWOOD 16 ENGLEWOOD 16 ENGLEWOOD | Unverified Unverified Unverified Unverified Unverified Verified Verified Verified Unverified Unverified Unverified Unverified Unverified Partially Verified Partially Verified Partially Verified Unverified | 6/4/1967 |
| 20-20-115-036-0000 20-20-117-002-0000 20-20-20-040-0000 20-20-116-031-0000 20-19-207-002-0000 20-19-207-002-0000 20-20-402-007-0000 20-20-402-007-0000 20-17-130-040-0000 20-17-213-024-0000 20-17-213-024-0000 20-17-301-002-0000 20-17-301-002-0000 20-17-301-002-0000 20-17-301-0000 20-20-201-0000 20-17-301-0000 20-20-201-0000 20-17-217-026-0000 20-17-217-026-0000 20-17-217-026-0000 20-17-217-020-0000 20-17-217-020-0000 | 6419 S JUSTINE ST 6530 S LOOMIS BLVD 6603 S JUSTINE ST 6323 S ABERDEEN ST 6640 S JUSTINE ST 1607 W 63RD ST 5830 S ELIZABETH ST 6719 S ABERDEEN ST 6452 S BISHOP ST 5219 S WOOD ST 5624 S PEORIA ST 1523 W 59TH ST 1524 W 63RD ST 1314 W 63RD ST 1310 W 63RD ST 6428 S MORGAN ST 5759 S MAY ST 5937 S ABERDEEN ST 5735 S SANGAMON ST | Owned by City | RS-3 RT-4 RS-3 RS-3 RS-3 RS-3 RS-3 RS-3 RS-3 RS-3 | 16 WEST ENGLEWOOD 16 WEST ENGLEWOOD 16 ENGLEWOOD 16 ENGLEWOOD 16 WEST ENGLEWOOD 16 WEST ENGLEWOOD 16 WEST ENGLEWOOD 16 WEST ENGLEWOOD 16 ENGLEWOOD 16 WEST ENGLEWOOD 16 ENGLEWOOD | Unverified Unverified Unverified Unverified Unverified Verified Verified Verified Unverified Unverified Unverified Unverified Unverified Unverified Unverified Partially Verified Partially Verified Unverified | 6/4/1967 |
| 20-20-115-036-0000 20-20-117-002-0000 20-20-20-040-0000 20-20-116-031-0000 20-19-207-002-0000 20-17-130-024-0000 20-20-110-044-0000 20-07-10-044-0000 20-07-10-044-0000 20-07-10-044-0000 20-07-31-024-0000 20-17-31-002-0000 20-07-323-035-0000 20-20-201-009-0000 20-17-321-035-0000 20-20-211-033-0000 20-17-217-026-0000 20-17-217-026-0000 20-17-217-026-0000 20-17-221-012-0000 20-17-211-030-0000 20-17-119-030-0000 | 6419 S JUSTINE ST 6530 S LOOMIS BLVD 6603 S JUSTINE ST 6323 S ABERDEEN ST 6640 S JUSTINE ST 1607 W 63RD ST 5830 S ELIZABETH ST 6719 S ABERDEEN ST 6452 S BISHOP ST 5219 S WOOD ST 5624 S PEORIA ST 1523 W 59TH ST 5314 S ASHLAND AVE 6347 S CARPENTER ST 1324 W 63RD ST 1101 W 63RD ST 1401 W 63RD ST 1408 S MORGAN ST 5759 S MAY ST 5937 S ABERDEEN ST 5731 S ABERDEEN ST 5735 S SANGAMON ST 5735 S SANGAMON ST 5712 S LOOMIS BLVD | Owned by City | RS-3 RT-4 RS-3 RS-3 RS-3 C1-2 M1-1 RS-3 RS-3 RS-3 RS-3 RS-3 RS-3 RS-3 RS-3 | 16 WEST ENGLEWOOD 16 WEST ENGLEWOOD 16 WEST ENGLEWOOD 16 ENGLEWOOD 16 WEST ENGLEWOOD 16 NEW CITY 16 ENGLEWOOD 16 NEW CITY 16 ENGLEWOOD 16 WEST ENGLEWOOD 16 TO SET ENGLEWOOD 16 ENGLEWOOD | Unverified Unverified Unverified Unverified Unverified Verified Verified Verified Verified Unverified Unverified Unverified Unverified Unverified Unverified Unverified Partially Verified Unverified | 6/4/1967 |
| 20-20-115-036-0000 20-20-117-002-0000 20-20-20-040-0000 20-20-116-031-0000 20-19-207-002-0000 20-19-207-002-0000 20-19-207-0000 20-20-402-007-0000 20-20-402-007-0000 20-17-213-024-0000 20-17-301-002-0000 20-17-301-002-0000 20-17-329-037-0000 20-20-203-020-0000 20-17-329-037-0000 20-20-211-033-0000 20-17-217-026-0000 20-17-217-026-0000 20-17-217-026-0000 20-17-191-030-0000 20-17-119-030-0000 20-17-119-030-0000 | 6419 S JUSTINE ST 6530 S LOOMIS BLVD 6603 S JUSTINE ST 6323 S ABERDEEN ST 6640 S JUSTINE ST 1607 W 63RD ST 5830 S ELIZABETH ST 6719 S ABERDEEN ST 6425 S BISHOP ST 5219 S WOOD ST 5249 S WOOD ST 5249 S FOORIA ST 1523 W 597H ST 5314 S ASHLAND AVE 6347 S CARPENTER ST 1324 W 63RD ST 1101 W 63RD ST 6428 S MORGAN ST 5795 S AMY ST 5937 S ABERDEEN ST 5735 S SANGAMON ST 5732 S LOOMIS BLVD 6618 S BISHOP ST | Owned by City | RS-3 RT-4 RS-3 RS-3 RS-3 RS-3 RS-3 RS-3 RS-3 RS-3 | 16 WEST ENGLEWOOD 16 WEST ENGLEWOOD 16 WEST ENGLEWOOD 16 ENGLEWOOD 16 WEST ENGLEWOOD 16 WEST ENGLEWOOD 16 ENGLEWOOD 16 ENGLEWOOD 16 ENGLEWOOD 16 ENGLEWOOD 16 NEW CITY 16 ENGLEWOOD 16 WEST ENGLEWOOD 16 WEST ENGLEWOOD | Unverified Unverified Unverified Unverified Unverified Verified Verified Verified Unverified Unverified Unverified Unverified Unverified Partially Verified Partially Verified Partially Verified Unverified | 6/4/1967 |
| 20-20-115-036-0000 20-20-117-002-0000 20-20-20-040-0000 20-20-116-031-0000 20-19-207-002-0000 20-19-207-002-0000 20-19-10-040-0000 20-20-402-007-0000 20-20-110-044-0000 20-17-213-024-0000 20-17-213-024-0000 20-17-301-002-0000 20-17-303-0000 20-20-203-020-0000 20-17-329-037-0000 20-20-201-033-0000 20-17-217-026-0000 20-17-119-030-0000 20-17-119-030-0000 20-17-119-030-0000 20-20-11-119-030-0000 20-20-11-119-030-0000 20-20-11-119-030-0000 20-11-119-030-0000 20-20-11-030-0000 20-11-119-030-0000 20-11-119-030-0000 20-11-119-030-0000 | 6419 S JUSTINE ST 6530 S LOOMIS BLVD 6603 S JUSTINE ST 6323 S ABERDEEN ST 6640 S JUSTINE ST 1607 W 63RD ST 5830 S ELIZABETH ST 6719 S ABERDEEN ST 6452 S BISHOP ST 5219 S WOOD ST 5624 S PEORIA ST 1523 W 59TH ST 1523 W 59TH ST 1314 S ASHLAND AVE 6347 S CARPENTER ST 1324 W 63RD ST 1101 W 63RD ST 1401 W 63RD ST 5793 S AMERDEEN ST 5793 S ABERDEEN ST 5735 S SANGAMON ST 5712 S LOOMIS BLVD 6618 S BISHOP ST 2124 W 68TH PL | Owned by City | RS-3 RT-4 RS-3 RS-3 RS-3 RS-3 RS-3 RS-3 RS-3 RS-3 | 16 WEST ENGLEWOOD 16 WEST ENGLEWOOD 16 ENGLEWOOD 16 ENGLEWOOD 16 WEST ENGLEWOOD 16 NEW CITY 16 ENGLEWOOD 16 WEST ENGLEWOOD 16 WEST ENGLEWOOD 16 WEST ENGLEWOOD 16 WEST ENGLEWOOD | Unverified Unverified Unverified Unverified Unverified Verified Verified Verified Unverified Unverified Unverified Unverified Unverified Unverified Unverified Partially Verified Partially Verified Unverified | 6/4/1967 |
| 20-20-115-036-0000 20-20-117-002-0000 20-20-20-040-0000 20-20-116-031-0000 20-19-207-002-0000 20-19-207-002-0000 20-19-207-0000 20-20-402-007-0000 20-20-402-007-0000 20-17-213-024-0000 20-17-301-002-0000 20-17-301-002-0000 20-17-329-037-0000 20-20-203-020-0000 20-17-329-037-0000 20-20-211-033-0000 20-17-217-026-0000 20-17-217-026-0000 20-17-217-026-0000 20-17-191-030-0000 20-17-119-030-0000 20-17-119-030-0000 | 6419 S JUSTINE ST 6530 S LOOMIS BLVD 6603 S JUSTINE ST 6323 S ABERDEEN ST 6640 S JUSTINE ST 1607 W 63RD ST 5830 S ELIZABETH ST 6719 S ABERDEEN ST 6425 S BISHOP ST 5219 S WOOD ST 5249 S WOOD ST 5249 S FOORIA ST 1523 W 597H ST 5314 S ASHLAND AVE 6347 S CARPENTER ST 1324 W 63RD ST 1101 W 63RD ST 6428 S MORGAN ST 5795 S AMY ST 5937 S ABERDEEN ST 5735 S SANGAMON ST 5732 S LOOMIS BLVD 6618 S BISHOP ST | Owned by City | RS-3 RT-4 RS-3 RS-3 RS-3 RS-3 RS-3 RS-3 RS-3 RS-3 | 16 WEST ENGLEWOOD 16 WEST ENGLEWOOD 16 WEST ENGLEWOOD 16 ENGLEWOOD 16 WEST ENGLEWOOD 16 WEST ENGLEWOOD 16 ENGLEWOOD 16 ENGLEWOOD 16 ENGLEWOOD 16 ENGLEWOOD 16 NEW CITY 16 ENGLEWOOD 16 WEST ENGLEWOOD 16 WEST ENGLEWOOD | Unverified Unverified Unverified Unverified Unverified Verified Verified Verified Unverified Unverified Unverified Unverified Unverified Partially Verified Partially Verified Partially Verified Unverified | 6/4/1967 |
| 20-20-115-036-0000 20-20-117-002-0000 20-20-20-040-0000 20-20-116-031-0000 20-19-207-002-0000 20-19-207-002-0000 20-19-10-040-0000 20-20-402-007-0000 20-20-110-044-0000 20-17-213-024-0000 20-17-213-024-0000 20-17-301-002-0000 20-17-303-0000 20-20-203-020-0000 20-17-329-037-0000 20-20-201-033-0000 20-17-217-026-0000 20-17-119-030-0000 20-17-119-030-0000 20-17-119-030-0000 20-20-11-119-030-0000 20-20-11-119-030-0000 20-20-11-119-030-0000 20-11-119-030-0000 20-20-11-030-0000 20-11-119-030-0000 20-11-119-030-0000 20-11-119-030-0000 | 6419 S JUSTINE ST 6530 S LOOMIS BLVD 6603 S JUSTINE ST 6323 S ABERDEEN ST 6640 S JUSTINE ST 1607 W 63RD ST 5830 S ELIZABETH ST 6719 S ABERDEEN ST 6452 S BISHOP ST 5219 S WOOD ST 5624 S PEORIA ST 1523 W 59TH ST 1523 W 59TH ST 1314 S ASHLAND AVE 6347 S CARPENTER ST 1324 W 63RD ST 1101 W 63RD ST 1401 W 63RD ST 5793 S AMERDEEN ST 5793 S ABERDEEN ST 5735 S SANGAMON ST 5712 S LOOMIS BLVD 6618 S BISHOP ST 2124 W 68TH PL | Owned by City | RS-3 RT-4 RS-3 RS-3 RS-3 RS-3 RS-3 RS-3 RS-3 RS-3 | 16 WEST ENGLEWOOD 16 WEST ENGLEWOOD 16 ENGLEWOOD 16 ENGLEWOOD 16 WEST ENGLEWOOD 16 NEW CITY 16 ENGLEWOOD 16 WEST ENGLEWOOD 16 WEST ENGLEWOOD 16 WEST ENGLEWOOD 16 WEST ENGLEWOOD | Unverified Unverified Unverified Unverified Unverified Verified Verified Verified Unverified Unverified Unverified Unverified Unverified Unverified Unverified Partially Verified Partially Verified Unverified | 6/4/1967 |
| 20-20-115-036-0000 20-20-117-002-0000 20-20-20-040-0000 20-20-116-031-0000 20-19-207-002-0000 20-17-130-024-0000 20-20-110-044-0000 20-20-110-044-0000 20-17-213-024-0000 20-17-213-024-0000 20-17-23-024-0000 20-17-23-020-0000 20-20-203-020-0000 20-17-213-020-0000 20-17-213-020-0000 20-17-131-020-0000 20-17-131-010-0000 20-17-131-010-0000 20-17-131-010-0000 20-17-119-030-0000 20-17-119-030-0000 20-17-119-030-0000 20-17-119-030-0000 20-17-119-030-0000 20-17-119-030-0000 20-17-119-030-0000 20-17-119-030-0000 | 6419 S JUSTINE ST 6530 S LOOMIS BLVD 6603 S JUSTINE ST 6323 S ABERDEEN ST 6640 S JUSTINE ST 1607 W 63RD ST 5830 S ELIZABETH ST 6719 S ABERDEEN ST 6452 S BISHOP ST 5219 S WOOD ST 5624 S PEORIA ST 1523 W 59TH ST 5314 S ASHLAND AVE 6347 S CARPENTER ST 1324 W 63RD ST 1101 W 63RD ST 1011 W 63RD ST 6428 S MORGAN ST 5759 S MAY ST 5937 S ABERDEEN ST 5735 S SANGAMON ST 5712 S LOOMIS BLVD 6618 S BISHOP ST 2124 W 68TH PL 6129 S ADA ST | Owned by City | RS-3 RT-4 RS-3 RS-3 RS-3 RS-3 RS-3 RS-3 RS-3 RS-3 | 16 WEST ENGLEWOOD 16 WEST ENGLEWOOD 16 WEST ENGLEWOOD 16 ENGLEWOOD 16 WEST ENGLEWOOD 16 WEST ENGLEWOOD 16 WEST ENGLEWOOD 16 WEST ENGLEWOOD 16 MEST ENGLEWOOD 16 NEW CITY 16 ENGLEWOOD 16 NEW CITY 16 ENGLEWOOD 16 NEW CITY 16 ENGLEWOOD 16 WEST ENGLEWOOD | Unverified Unverified Unverified Unverified Unverified Verified Verified Verified Verified Unverified | 6/4/1967 |
| 20-20-115-036-0000 20-20-117-002-0000 20-20-20-040-0000 20-20-116-031-0000 20-19-207-002-0000 20-19-207-002-0000 20-19-207-002-0000 20-20-402-007-0000 20-20-402-007-0000 20-17-301-002-0000 20-17-301-002-0000 20-17-301-002-0000 20-17-329-037-0000 20-20-203-0000 20-17-329-037-0000 20-20-201-009-0000 20-17-217-026-0000 20-17-217-026-0000 20-17-217-026-0000 20-17-329-037-0000 20-17-329-037-0000 20-17-321-018-0000 20-17-321-018-0000 20-17-321-018-0000 20-17-321-018-0000 20-17-321-018-0000 | 6419 S JUSTINE ST 6530 S LOOMIS BLVD 6603 S JUSTINE ST 6323 S ABERDEEN ST 6640 S JUSTINE ST 1607 W 63RD ST 5830 S ELIZABETH ST 6719 S ABERDEEN ST 6425 S BISHOP ST 5219 S WOOD ST 5249 S WOOD ST 5249 S PEORIA ST 1523 W 597H ST 5314 S ASHLAND AVE 6347 S CARPENTER ST 1324 W 63RD ST 1101 W 63RD ST 6428 S MORGAN ST 5795 S MAY ST 5937 S ABERDEEN ST 5735 S SANGAMON ST 5732 S SANGAMON ST 5732 S LOOMIS BLVD 6618 S BISHOP ST 2124 W 687H PL 6129 S ADA ST 6233 S ABERDEEN ST | Owned by City | RS-3 RT-4 RS-3 RS-3 RS-3 RS-3 RS-3 RS-3 RS-3 RS-3 | 16 WEST ENGLEWOOD 16 WEST ENGLEWOOD 16 WEST ENGLEWOOD 16 ENGLEWOOD 16 ENGLEWOOD 16 WEST ENGLEWOOD 16 WEST ENGLEWOOD 16 ENGLEWOOD 16 ENGLEWOOD 16 ENGLEWOOD 16 ENGLEWOOD 16 NEW CITY 16 ENGLEWOOD 16 NEW CITY 16 ENGLEWOOD 16 NEW CITY 16 ENGLEWOOD 16 WEST ENGLEWOOD | Unverified Unverified Unverified Unverified Unverified Verified Verified Verified Unverified Unverified Unverified Unverified Unverified Partially Verified Partially Verified Partially Verified Unverified | 6/4/1967 |
| 20-20-115-036-0000 20-20-117-002-0000 20-20-107-002-0000 20-20-116-031-0000 20-19-207-002-0000 20-17-130-024-0000 20-20-402-007-0000 20-20-402-007-0000 20-17-213-024-0000 20-17-213-024-0000 20-17-213-024-0000 20-17-233-0000 20-20-203-020-0000 20-17-302-0000 20-17-302-0000 20-17-302-0000 20-17-303-0000 20-17-317-026-0000 20-17-318-010-0000 20-17-318-010-0000 20-17-318-011-0000 20-17-318-011-0000 20-17-318-011-0000 20-17-318-011-0000 20-17-318-011-0000 20-17-318-011-0000 20-17-318-011-0000 20-17-318-011-0000 20-17-318-011-0000 20-17-318-011-0000 20-17-318-011-0000 20-17-318-011-0000 20-17-318-011-0000 20-17-318-011-0000 | 6419 S JUSTINE ST 6530 S LOOMIS BLVD 6603 S JUSTINE ST 6323 S ABERDEEN ST 6640 S JUSTINE ST 1607 W 63RD ST 5830 S ELIZABETH ST 6719 S ABERDEEN ST 6412 S BHOP ST 5219 S WOOD ST 5624 S PEORIA ST 1523 W 59TH ST 5314 S ASHLAND AVE 6347 S CARPENTER ST 1324 W 63RD ST 1101 W 63RD ST 1401 W 63RD ST 1593 S ABERDEEN ST 5759 S MAY ST 5937 S ABERDEEN ST 5735 S SANGAMON ST 5712 S LOOMIS BLVD 6618 S BISHOP ST 2124 W 68TH PL 6129 S ADA ST 6233 S ABERDEEN ST 6235 CARPENTER ST | Owned by City | RS-3 RT-4 RS-3 RS-3 RS-3 RS-3 RS-3 RS-3 RS-3 RS-3 | 16 WEST ENGLEWOOD 16 WEST ENGLEWOOD 16 WEST ENGLEWOOD 16 ENGLEWOOD 16 WEST ENGLEWOOD 16 WEST ENGLEWOOD 16 WEST ENGLEWOOD 16 WEST ENGLEWOOD 16 MEST ENGLEWOOD 16 NEW CITY 16 ENGLEWOOD 16 NEW CITY 16 ENGLEWOOD 16 NEW CITY 16 ENGLEWOOD 16 WEST ENGLEWOOD 16 ENGLEWOOD | Unverified Unverified Unverified Unverified Unverified Verified Verified Verified Verified Unverified | 6/4/1967 |
| 20-20-115-036-0000 20-20-117-002-0000 20-20-20-040-0000 20-20-116-031-0000 20-19-207-002-0000 20-19-207-002-0000 20-19-207-002-0000 20-20-402-007-0000 20-20-402-007-0000 20-17-301-002-0000 20-17-301-002-0000 20-17-301-002-0000 20-17-329-037-0000 20-20-203-0000 20-17-329-037-0000 20-20-211-033-0000 20-17-217-026-0000 20-17-217-026-0000 20-17-217-018-0000 20-17-321-018-0000 20-17-321-018-0000 20-17-418-016-0000 20-17-418-016-0000 20-17-426-012-0000 20-17-418-016-0000 20-17-418-016-0000 20-17-418-016-0000 20-17-418-016-0000 20-17-418-016-0000 20-17-418-016-0000 20-17-112-027-0000 | 6419 S JUSTINE ST 6530 S LOOMIS BLVD 6603 S JUSTINE ST 6323 S ABERDEEN ST 6640 S JUSTINE ST 1607 W 63RD ST 5830 S ELIZABETH ST 6719 S ABERDEEN ST 6425 S BISHOP ST 5219 S WOOD ST 5249 S WOOD ST 5249 S FOOR ST 523 W 597H ST 5314 S ASHLAND AVE 6347 S CARPENTER ST 1324 W 63RD ST 1101 W 63RD ST 6428 S MORGAN ST 5795 S MAY ST 5937 S ABERDEEN ST 5735 S SANGAMON ST 5732 S SANGAMON ST 5732 S BISHOP ST 2124 W 687H PL 6129 S ADA ST 6233 S ABERDEEN ST 6233 S ABERDEEN ST 6233 S ABERDEEN ST 5623 S ABERDEEN ST 5624 S ABERDEEN ST 5625 S ABERDEEN ST 5626 S ABERDEEN ST 5626 S ABERDEEN ST 5626 S ABERDEEN ST 5640 S | Owned by City | RS-3 RT-4 RS-3 RS-3 RS-3 RS-3 RS-3 RS-3 RS-3 RS-3 | 16 WEST ENGLEWOOD 16 WEST ENGLEWOOD 16 WEST ENGLEWOOD 16 ENGLEWOOD 16 ENGLEWOOD 16 WEST ENGLEWOOD 16 WEST ENGLEWOOD 16 ENGLEWOOD 16 ENGLEWOOD 16 ENGLEWOOD 16 ENGLEWOOD 16 ENGLEWOOD 16 NEW CITY 16 ENGLEWOOD 16 NEW CITY 16 ENGLEWOOD 16 NEW CITY 16 ENGLEWOOD 16 WEST ENGLEWOOD 16 WEST ENGLEWOOD 16 WEST ENGLEWOOD 16 WEST ENGLEWOOD 16 WEST ENGLEWOOD 16 ENGLEWOOD 16 ENGLEWOOD | Unverified Unverified Unverified Unverified Unverified Verified Verified Verified Unverified Unverified Unverified Unverified Unverified Unverified Partially Verified Partially Verified Partially Verified Unverified | 6/4/1967 |
| 20-20-115-036-0000 20-20-117-002-0000 20-20-107-002-0000 20-20-116-031-0000 20-19-207-002-0000 20-19-207-002-0000 20-19-10-004-0000 20-20-402-007-0000 20-20-110-044-0000 20-17-213-024-0000 20-17-213-024-0000 20-17-301-002-0000 20-17-303-0000 20-20-203-020-0000 20-17-329-037-0000 20-20-201-009-0000 20-17-217-026-0000 20-17-119-030-0000 20-17-119-030-0000 20-17-119-030-0000 20-17-321-018-0000 20-17-321-018-0000 20-17-321-018-0000 20-17-321-018-0000 20-17-418-016-0000 20-17-418-016-0000 20-17-120-0000 20-17-120-0000 20-17-120-0000 20-17-120-0000 20-17-120-0000 20-17-120-0000 20-17-120-0000 20-17-120-0000 20-17-120-0000 20-17-120-0000 20-17-120-0000 20-17-120-0000 20-19-108-0000 20-19-108-026-0000 | 6419 S JUSTINE ST 6530 S LOOMIS BLVD 6603 S JUSTINE ST 6323 S ABERDEEN ST 6640 S JUSTINE ST 1607 W 63RD ST 5830 S ELIZABETH ST 6719 S ABERDEEN ST 6452 S BISHOP ST 5219 S WOOD ST 5219 S WOOD ST 5243 P 69718 ST 1523 W 5971 ST 1314 S ASHLAND AVE 6347 S CARPENTER ST 1324 W 63RD ST 1101 W 63RD ST 1401 W 63RD ST 15937 S ABERDEEN ST 5759 S MAY ST 5737 S ABERDEEN ST 5731 S S BISHOP ST 2124 W 6871 PL 6129 S ADA ST 6233 S ABERDEEN ST 5732 S ABERDEEN ST 5732 S ABERDEEN ST 5733 S ABERDEEN ST 5734 S ABERDEEN ST 5735 S ABERDEEN ST 5736 S ABERDEEN ST 5736 S ABERDEEN ST 5736 S ABERDEEN ST 5737 S ABERDEEN ST 5738 S ABERDEEN ST 5738 S ABERDEEN ST 6233 S ABERDEEN ST 57410 S ABERDEEN ST 5759 S ABERDEEN ST | Owned by City | RS-3 RT-4 RS-3 RS-3 RS-3 RS-3 RS-3 RS-3 RS-3 RS-3 | 16 WEST ENGLEWOOD 16 WEST ENGLEWOOD 16 ENGLEWOOD 16 ENGLEWOOD 16 WEST ENGLEWOOD 16 NEW CITY 16 ENGLEWOOD 16 NEW CITY 16 ENGLEWOOD 16 WEST ENGLEWOOD 16 WEST ENGLEWOOD 16 WEST ENGLEWOOD 16 WEST ENGLEWOOD 16 CHICLAGO LAWN | Unverified Unverified Unverified Unverified Unverified Verified Verified Verified Verified Unverified Unverified Unverified Unverified Unverified Unverified Partially Verified Partially Verified Unverified | 6/4/1967 |
| 20-20-115-036-0000 20-20-117-002-0000 20-20-20-040-0000 20-20-116-031-0000 20-19-207-002-0000 20-17-130-024-0000 20-20-402-007-0000 20-20-402-007-0000 20-17-213-024-0000 20-17-213-024-0000 20-17-213-024-0000 20-17-233-0000 20-20-203-020-0000 20-17-309-0000 20-17-309-0000 20-17-309-0000 20-17-309-0000 20-17-319-0000 20-17-319-0000 20-17-319-0000 20-17-319-0000 20-17-319-0000 20-17-319-0000 20-17-319-0000 20-17-319-0000 20-17-319-0000 20-17-319-0000 20-17-319-0000 20-17-319-0000 20-17-319-0000 20-17-319-0000 20-17-319-0000 20-17-319-0000 20-17-319-0000 20-17-319-0000 20-17-319-0000 20-17-319-0000 20-17-319-0000 20-17-319-0000 20-17-319-0000 20-17-319-0000 20-17-319-0000 20-17-319-0000 20-17-319-0000 20-17-319-0000 20-17-319-0000 20-17-108-026-0000 20-20-20-9017-0000 | 6419 S JUSTINE ST 6530 S LOOMIS BLVD 6603 S JUSTINE ST 6323 S ABERDEEN ST 6640 S JUSTINE ST 1607 W 63RD ST 5830 S ELIZABETH ST 6719 S ABERDEEN ST 6412 S SHOP ST 5219 S WOOD ST 5219 S WOOD ST 5242 S PEORIA ST 1523 W 59TH ST 5314 S ASHLAND AVE 6347 S CARPENTER ST 1324 W 63RD ST 1101 W 63RD ST 1101 W 63RD ST 1401 W 63RD ST 1593 S ABERDEEN ST 5735 S ABERDEEN ST 5735 S SANGAMON ST 5735 S SANGAMON ST 5712 S LOOMIS BLVD 6618 S BISHOP ST 12124 W 68TH PL 6129 S ADA ST 6233 S ABERDEEN ST 6233 S ABERDEEN ST 6233 S ABERDEEN ST 6235 CARPENTER ST 6410 S HOYNE AVE 6424 S CLAREMONT AVE 6445 S LAREMONT AVE 6445 S LAREMONT AVE | Owned by City | RS-3 RT-4 RS-3 RS-3 RS-3 RS-3 RS-3 RS-3 RS-3 RS-3 | 16 WEST ENGLEWOOD 16 MEST ENGLEWOOD 16 NEW CITY 16 ENGLEWOOD 16 NEW CITY 16 ENGLEWOOD 16 NEW CITY 16 ENGLEWOOD 16 WEST ENGLEWOOD 16 CHICAGO LAWN 16 ENGLEWOOD | Unverified Unverified Unverified Unverified Unverified Verified Verified Verified Verified Unverified | 6/4/1967 |
| 20-20-115-036-0000 20-20-117-002-0000 20-20-20-040-0000 20-20-116-031-0000 20-19-207-002-0000 20-19-207-002-0000 20-19-207-002-0000 20-20-402-007-0000 20-20-110-044-0000 20-17-301-002-0000 20-17-301-002-0000 20-17-301-002-0000 20-17-301-002-0000 20-17-329-037-0000 20-20-203-0000 20-17-329-037-0000 20-17-139-0000 20-17-217-026-0000 20-17-217-026-0000 20-17-217-018-0000 20-17-321-018-0000 20-17-321-018-0000 20-17-418-016-0000 20-17-418-016-0000 20-17-418-016-0000 20-17-418-016-0000 20-17-112-027-0000 20-19-108-026-0000 20-19-108-026-0000 20-19-108-026-0000 20-17-225-013-0000 20-17-225-013-0000 | 6419 S JUSTINE ST 6530 S LOOMIS BLVD 6603 S JUSTINE ST 6323 S ABERDEEN ST 6640 S JUSTINE ST 1607 W 63RD ST 5830 S ELIZABETH ST 6719 S ABERDEEN ST 6452 S BISHOP ST 5219 S WOOD ST 5219 S WOOD ST 5243 P 600 ST 5243 W 59TH ST 1523 W 59TH ST 1524 W 63RD ST 1101 W 63RD ST 1401 W 63RD ST 1401 W 63RD ST 1579 S MAY ST 579 S MAY ST 5793 S ABERDEEN ST 5735 S SANGAMON ST 5712 S LOOMIS BLVD 6618 S BISHOP ST 2124 W 68TH PL 6129 S ADA ST 6233 S ABERDEEN ST 6127 S ABERDEEN ST 6128 S ADA ST 6128 S ADA ST 6128 S ADA ST 6127 S ABERDEEN ST 6127 S ABERDEEN ST 6127 S ABERDEEN ST 6127 S ABERDEEN ST 6128 S ADA ST 6129 S ADA ST | Owned by City | RS-3 RT-4 RS-3 RS-3 RS-3 RS-3 RS-3 RS-3 RS-3 RS-3 | 16 WEST ENGLEWOOD 16 WEST ENGLEWOOD 16 WEST ENGLEWOOD 16 ENGLEWOOD 16 ENGLEWOOD 16 WEST ENGLEWOOD 16 WEST ENGLEWOOD 16 WEST ENGLEWOOD 16 WEST ENGLEWOOD 16 WEST ENGLEWOOD 16 WEST ENGLEWOOD 16 CENGLEWOOD 16 ENGLEWOOD 16 OWEST ENGLEWOOD 16 ENGLEWOOD | Unverified Unverified Unverified Unverified Unverified Verified Verified Verified Verified Unverified Unverified Unverified Unverified Unverified Partially Verified Partially Verified Partially Verified Unverified | 6/4/1967 |
| 202-0115-036-0000 20-20-117-002-0000 20-20-140-0000 20-20-140-0000 20-19-207-002-0000 20-17-30-02-0000 20-17-319-024-0000 20-17-319-024-0000 20-17-310-024-0000 20-17-31-024-0000 20-17-31-02-0000 20-17-31-02-0000 20-17-321-03-0000 20-20-30-20-0000 20-17-321-03-0000 20-17-321-03-0000 20-17-321-03-0000 20-17-321-03-0000 20-17-321-03-0000 20-17-321-03-0000 20-17-321-03-0000 20-17-321-03-0000 20-17-321-03-0000 20-17-321-03-0000 20-17-321-03-0000 20-17-321-03-0000 20-17-321-03-0000 20-17-321-03-0000 20-17-321-03-0000 20-17-321-03-0000 20-17-321-03-0000 20-17-321-03-0000 20-17-321-03-0000 20-17-321-03-0000 20-17-321-03-0000 20-17-321-03-0000 20-17-321-03-0000 20-17-321-03-0000 20-17-321-03-0000 20-17-321-03-0000 20-17-321-03-0000 20-17-321-03-0000 20-17-325-035-0000 | 6419 S JUSTINE ST 6530 S LOOMIS BLVD 6603 S JUSTINE ST 6323 S ABERDEEN ST 6640 S JUSTINE ST 1607 W 63RD ST 5830 S ELIZABETH ST 6719 S ABERDEEN ST 6452 S BISHOP ST 5219 S WOOD ST 5219 S WOOD ST 5243 S PEORIA ST 1523 W 597H ST 5314 S ASHLAND AVE 6447 S CARPENTER ST 1324 W 63RD ST 1101 W 63RD ST 1401 W 63RD ST 1507 S ABERDEEN ST 5759 S MAY ST 5937 S ABERDEEN ST 5735 S SAMS AND ST 5712 S LOOMIS BLVD 6618 S BISHOP ST 1214 W 63RT PL 6129 S ADA ST 6233 S ABERDEEN ST 5736 S ABERDEEN ST 5712 S ABERDEEN ST 5712 S ABERDEEN ST 5804 S CARPENTER ST 6410 S HOYNE AVE 6445 S LAREMONT AVE 6445 S MAY ST 5804 S CARPENTER ST 6410 S HOYNE AVE 6445 S MAY ST 5804 S ABERDEEN ST 5804 S CARPENTER ST 6410 S HOYNE AVE 6445 S MAY ST 5804 S ABERDEEN ST | Owned by City | RS-3 RT-4 RS-3 RS-3 RS-3 RS-3 RS-3 RS-3 RS-3 RS-3 | 16 WEST ENGLEWOOD 16 WEST ENGLEWOOD 16 WEST ENGLEWOOD 16 ENGLEWOOD 16 WEST ENGLEWOOD 16 NEW CITY 16 ENGLEWOOD 16 NEW CITY 16 ENGLEWOOD 16 WEST ENGLEWOOD 16 WEST ENGLEWOOD 16 WEST ENGLEWOOD 16 WEST ENGLEWOOD 16 CHICLAGO LAWN 16 ENGLEWOOD | Unverified Unverified Unverified Unverified Unverified Verified Verified Verified Verified Unverified Unverified Unverified Unverified Unverified Unverified Unverified Partially Verified Partially Verified Unverified | 6/4/1967 |
| 20-20-115-036-0000 20-20-117-002-0000 20-20-20-040-0000 20-20-116-031-0000 20-19-207-002-0000 20-17-130-024-0000 20-20-402-007-0000 20-20-402-007-0000 20-17-310-02-0000 20-17-310-02-0000 20-17-310-02-0000 20-17-310-02-0000 20-17-310-02-0000 20-17-310-02-0000 20-17-310-02-0000 20-17-310-0000 20-17-310-0000 20-17-310-0000 20-17-310-0000 20-17-310-0000 20-17-310-0000 20-17-310-0000 20-17-310-0000 20-17-310-0000 20-17-310-0000 20-17-310-0000 20-17-310-0000 20-17-310-0000 20-17-310-0000 20-17-310-0000 20-17-310-0000 20-17-310-0000 20-17-310-0000 20-17-310-0000 20-17-310-0000 20-17-310-0000 20-17-310-0000 20-17-310-0000 20-17-310-0000 20-17-310-0000 20-17-310-0000 20-17-310-0000 20-17-310-0000 20-17-310-0000 20-17-310-0000 20-17-310-0000 20-17-326-013-0000 20-17-326-013-0000 20-17-326-013-0000 20-17-326-035-0000 20-20-109-035-0000 | 6419 S JUSTINE ST 6530 S LOOMIS BLVD 6603 S JUSTINE ST 6323 S ABERDEEN ST 6640 S JUSTINE ST 16670 W 63RD ST 5830 S ELIZABETH ST 6719 S ABERDEEN ST 6412 S SHOP ST 5219 S WOOD ST 5219 S WOOD ST 5245 S PEORIA ST 1323 W 59TH ST 5314 S ASHLAND AVE 6347 S CARPENTER ST 1324 W 63RD ST 1101 W 63RD ST 1101 W 63RD ST 1401 W 63RD ST 1593 S ABERDEEN ST 5735 S ABERDEEN ST 5735 S SANGAMON ST 5735 S SANGAMON ST 5712 S LOOMIS BLVD 6618 S BISHOP ST 12124 W 68TH PL 6129 S ADA ST 6233 S ABERDEEN ST 6233 S ABERDEEN ST 6235 CARPENTER ST 6410 S HOYNE AVE 6445 S MAY ST 5804 S CARPENTER ST 6410 S HOYNE AVE 6445 S MAY ST 5804 S CARPENTER ST 6410 S HOYNE AVE 6445 S MAY ST 5804 S CARPENTER ST 6410 S HOYNE AVE 6445 S MAY ST 5804 S CARPENTER ST 6410 S HOYNE AVE 6445 S MAY ST 5804 S CARPENTER ST 6410 S HOYNE AVE 6445 S LAFLIN ST 6245 S LAFLIN ST | Owned by City | RS-3 RT-4 RS-3 RS-3 RS-3 RS-3 RS-3 RS-3 RS-3 RS-3 | 16 WEST ENGLEWOOD 16 MEST ENGLEWOOD 16 MEST ENGLEWOOD 16 NEW CITY 16 ENGLEWOOD 16 NEW CITY 16 ENGLEWOOD 16 NEW CITY 16 ENGLEWOOD 16 WEST ENGLEWOOD 16 CHICAGO LAWN 16 ENGLEWOOD 16 WEST ENGLEWOOD | Unverified Unverified Unverified Unverified Unverified Verified Verified Verified Verified Unverified Unverified Unverified Unverified Unverified Partially Verified Partially Verified Partially Verified Unverified | 6/4/1967 |
| 20-20-115-036-0000 20-20-117-002-0000 20-20-10000 20-20-116-031-0000 20-19-207-002-0000 20-19-207-002-0000 20-19-207-002-0000 20-110-044-0000 20-20-110-044-0000 20-17-301-002-0000 20-17-301-002-0000 20-17-301-002-0000 20-17-301-002-0000 20-17-329-037-0000 20-20-203-000-0000 20-17-217-026-0000 20-17-217-026-0000 20-17-217-026-0000 20-17-217-018-0000 20-17-217-018-0000 20-17-217-018-0000 20-17-217-018-0000 20-17-217-018-0000 20-17-217-018-0000 20-17-217-018-0000 20-17-217-018-0000 20-17-217-018-0000 20-17-217-018-0000 20-17-217-018-0000 20-17-226-019-0000 20-17-226-019-0000 20-17-226-019-0000 20-17-226-019-0000 20-17-226-019-0000 20-17-226-019-0000 20-17-326-019-0000 20-17-326-019-0000 20-17-326-019-0000 20-17-326-019-0000 20-17-326-019-0000 20-17-326-035-0000 20-20-019-035-0000 20-19-035-00000 20-19-046-017-0000 | 6419 S JUSTINE ST 6530 S LOOMIS BLVD 6603 S JUSTINE ST 6232 S ABERDEEN ST 6640 S JUSTINE ST 1607 W 63RD ST 5830 S ELIZABETH ST 6719 S ABERDEEN ST 6452 S BISHOP ST 5219 S WOOD ST 5249 S FOOR ST 1523 W 59TH ST 1523 W 59TH ST 1524 W 63RD ST 1011 W 63RD ST 1101 W 63RD ST 1214 W 63RD ST 1257 S ABERDEEN ST 1258 S MORGAN ST 1259 S MAY ST 1259 S MAY ST 1259 S MAY ST 1272 S LOOMIS BLVD 6618 S BISHOP ST 12124 W 68TH PL 1212 S ADA ST 1223 S ABERDEEN ST 1224 S CLAREMONT AVE 1245 S CLAREMONT AVE 1245 S CLAREMONT AVE 1245 S LAFLIN ST 1245 S LAFLIN ST 1246 S LAFLIN ST 1246 S LAFLIN ST 1246 S S LAFLIN ST 1246 S S LAFLIN ST 1246 S S ABERDEEN ST 1246 S S LAFLIN ST 1246 S S ABLIN ST 1257 S ABLIN ST 1257 S ABLIN ST 1246 S S ABLIN ST 1246 S S ABLIN ST 1257 S ABLIN ST | Owned by City | RS-3 RT-4 RS-3 RS-3 RS-3 RS-3 RS-3 RS-3 RS-3 RS-3 | 16 WEST ENGLEWOOD 16 WEST ENGLEWOOD 16 ENGLEWOOD 16 ENGLEWOOD 16 WEST ENGLEWOOD 16 NEST ENGLEWOOD 16 WEST ENGLEWOOD 16 WEST ENGLEWOOD 16 WEST ENGLEWOOD | Unverified Unverified Unverified Unverified Unverified Verified Verified Verified Verified Unverified Unverified Unverified Unverified Unverified Unverified Partially Verified Partially Verified Partially Verified Unverified Partially Verified Partially Verified Partially Verified | 6/4/1967 |
| 20-20-115-036-0000 20-20-117-002-0000 20-20-20-040-0000 20-20-116-031-0000 20-19-207-002-0000 20-17-130-024-0000 20-20-402-007-0000 20-20-402-007-0000 20-17-310-02-0000 20-17-310-02-0000 20-17-310-02-0000 20-17-310-02-0000 20-17-310-02-0000 20-17-310-02-0000 20-17-310-02-0000 20-17-310-0000 20-17-310-0000 20-17-310-0000 20-17-310-0000 20-17-310-0000 20-17-310-0000 20-17-310-0000 20-17-310-0000 20-17-310-0000 20-17-310-0000 20-17-310-0000 20-17-310-0000 20-17-310-0000 20-17-310-0000 20-17-310-0000 20-17-310-0000 20-17-310-0000 20-17-310-0000 20-17-310-0000 20-17-310-0000 20-17-310-0000 20-17-310-0000 20-17-310-0000 20-17-310-0000 20-17-310-0000 20-17-310-0000 20-17-310-0000 20-17-310-0000 20-17-310-0000 20-17-310-0000 20-17-310-0000 20-17-326-013-0000 20-17-326-013-0000 20-17-326-013-0000 20-17-326-035-0000 20-20-109-035-0000 | 6419 S JUSTINE ST 6530 S LOOMIS BLVD 6603 S JUSTINE ST 6323 S ABERDEEN ST 6640 S JUSTINE ST 16670 W 63RD ST 5830 S ELIZABETH ST 6719 S ABERDEEN ST 6412 S SHOP ST 5219 S WOOD ST 5219 S WOOD ST 5245 S PEORIA ST 1323 W 59TH ST 5314 S ASHLAND AVE 6347 S CARPENTER ST 1324 W 63RD ST 1101 W 63RD ST 1101 W 63RD ST 1401 W 63RD ST 1593 S ABERDEEN ST 5735 S ABERDEEN ST 5735 S SANGAMON ST 5735 S SANGAMON ST 5712 S LOOMIS BLVD 6618 S BISHOP ST 12124 W 68TH PL 6129 S ADA ST 6233 S ABERDEEN ST 6233 S ABERDEEN ST 6235 CARPENTER ST 6410 S HOYNE AVE 6445 S MAY ST 5804 S CARPENTER ST 6410 S HOYNE AVE 6445 S MAY ST 5804 S CARPENTER ST 6410 S HOYNE AVE 6445 S MAY ST 5804 S CARPENTER ST 6410 S HOYNE AVE 6445 S MAY ST 5804 S CARPENTER ST 6410 S HOYNE AVE 6445 S MAY ST 5804 S CARPENTER ST 6410 S HOYNE AVE 6445 S LAFLIN ST 6245 S LAFLIN ST | Owned by City | RS-3 RT-4 RS-3 RS-3 RS-3 RS-3 RS-3 RS-3 RS-3 RS-3 | 16 WEST ENGLEWOOD 16 MEST ENGLEWOOD 16 MEST ENGLEWOOD 16 NEW CITY 16 ENGLEWOOD 16 NEW CITY 16 ENGLEWOOD 16 NEW CITY 16 ENGLEWOOD 16 WEST ENGLEWOOD 16 CHICAGO LAWN 16 ENGLEWOOD 16 WEST ENGLEWOOD | Unverified Unverified Unverified Unverified Unverified Verified Verified Verified Verified Unverified Unverified Unverified Unverified Unverified Partially Verified Partially Verified Partially Verified Unverified | 6/4/1967 |
| 20-20-115-036-0000 20-20-117-002-0000 20-20-10000 20-20-116-031-0000 20-19-207-002-0000 20-19-207-002-0000 20-19-207-002-0000 20-110-044-0000 20-20-110-044-0000 20-17-301-002-0000 20-17-301-002-0000 20-17-301-002-0000 20-17-301-002-0000 20-17-329-037-0000 20-20-203-000-0000 20-17-217-026-0000 20-17-217-026-0000 20-17-217-026-0000 20-17-217-018-0000 20-17-217-018-0000 20-17-217-018-0000 20-17-217-018-0000 20-17-217-018-0000 20-17-217-018-0000 20-17-217-018-0000 20-17-217-018-0000 20-17-217-018-0000 20-17-217-018-0000 20-17-217-018-0000 20-17-226-019-0000 20-17-226-019-0000 20-17-226-019-0000 20-17-226-019-0000 20-17-226-019-0000 20-17-226-019-0000 20-17-326-019-0000 20-17-326-019-0000 20-17-326-019-0000 20-17-326-019-0000 20-17-326-019-0000 20-17-326-035-0000 20-20-019-035-0000 20-19-035-00000 20-19-046-017-0000 | 6419 S JUSTINE ST 6530 S LOOMIS BLVD 6603 S JUSTINE ST 6232 S ABERDEEN ST 6640 S JUSTINE ST 1607 W 63RD ST 5830 S ELIZABETH ST 6719 S ABERDEEN ST 6452 S BISHOP ST 5219 S WOOD ST 5249 S FOOR ST 1523 W 59TH ST 1523 W 59TH ST 1524 W 63RD ST 1011 W 63RD ST 1101 W 63RD ST 1214 W 63RD ST 1257 S ABERDEEN ST 1258 S MORGAN ST 1259 S MAY ST 1259 S MAY ST 1259 S MAY ST 1272 S LOOMIS BLVD 6618 S BISHOP ST 12124 W 68TH PL 1212 S ADA ST 1223 S ABERDEEN ST 1224 S CLAREMONT AVE 1245 S CLAREMONT AVE 1245 S CLAREMONT AVE 1245 S LAFLIN ST 1245 S LAFLIN ST 1246 S S ABERDEEN ST 1245 S LAFLIN ST 1246 S LAFLIN ST 1246 S LAFLIN ST 1246 S S LAFLIN ST 1246 S S ABERDEEN ST 1246 S LAFLIN ST 1246 S LAFLIN ST 1257 S ABERDEEN ST 1246 S LAFLIN ST 1246 S LAFLIN ST 1257 S ABERDEEN ST 1246 S LAFLIN ST 1246 S S LAFLIN ST 1257 S ABERDEEN ST 1246 S LAFLIN ST 1246 S S LAFLIN ST | Owned by City | RS-3 RT-4 RS-3 RS-3 RS-3 RS-3 RS-3 RS-3 RS-3 RS-3 | 16 WEST ENGLEWOOD 16 WEST ENGLEWOOD 16 ENGLEWOOD 16 ENGLEWOOD 16 WEST ENGLEWOOD 16 NEST ENGLEWOOD 16 WEST ENGLEWOOD 16 WEST ENGLEWOOD 16 WEST ENGLEWOOD | Unverified Unverified Unverified Unverified Unverified Verified Verified Verified Verified Unverified Unverified Unverified Unverified Unverified Unverified Partially Verified Partially Verified Partially Verified Unverified Partially Verified Partially Verified Partially Verified | 6/4/1967 |
| 202-0115-036-0000 20-20-117-002-0000 20-20-140-0000 20-20-140-0000 20-20-140-0000 20-19-207-002-0000 20-17-319-024-0000 20-20-402-007-0000 20-20-110-044-0000 20-07-412-008-0000 20-17-310-02-0000 20-17-310-02-0000 20-17-310-02-0000 20-17-310-02-0000 20-17-310-02-0000 20-17-310-02-0000 20-17-310-0000 20-17-310-0000 20-17-117-026-0000 20-17-211-012-0000 20-17-211-012-0000 20-17-211-013-0000 20-17-311-030-0000 20-17-311-030-0000 20-17-311-030-0000 20-17-311-030-0000 20-17-311-030-0000 20-17-311-030-0000 20-17-311-030-0000 20-17-311-030-0000 20-17-311-030-0000 20-17-311-030-0000 20-17-311-030-0000 20-17-311-030-0000 20-17-311-030-0000 20-17-311-030-0000 20-17-311-030-0000 20-17-311-030-0000 20-17-311-030-0000 20-17-311-030-0000 20-17-312-030-0000 20-19-315-03000 20-19-305-0000 20-19-406-017-0000 20-19-406-017-0000 20-19-406-017-0000 20-19-406-017-0000 | 6419 S JUSTINE ST 6530 S LOOMIS BLVD 6603 S JUSTINE ST 6323 S ABERDEEN ST 6640 S JUSTINE ST 1607 W 63RD ST 5830 S ELIZABETH ST 6719 S ABERDEEN ST 6452 S BISHOP ST 5219 S WOOD ST 5219 S WOOD ST 52624 S PEORIA ST 1523 W 597H ST 5314 S ASHLAND AVE 6437 S CARPENTER ST 1324 W 63RD ST 1101 W 63RD ST 1401 W 63RD ST 15759 S MAY ST 5937 S ABERDEEN ST 5759 S MAY ST 5937 S ABERDEEN ST 57315 S ABERDEEN ST 5732 S S ABERDEEN ST 5732 S ABERDEEN ST 5732 S ABERDEEN ST 5732 S ABERDEEN ST 5734 S ABERDEEN ST 5735 S ABERDEEN ST 5736 S ABERDEEN ST 5640 S CARPENTER ST 6410 S HOYNE AVE 6445 S MAY ST 5804 S CARPENTER ST 6410 S HOYNE AVE 6445 S MAY ST 5804 S ABERDEEN ST 5804 S CARPENTER ST 6410 S HOYNE AVE 6445 S MAY ST 5804 S ABERDEEN ST 6426 S LAFLIN ST 6426 S LAFLIN ST 6426 S LAFLIN ST 6735 S PAULINA ST 6735 S PAULINA ST 6735 S PAULINA ST 6741 S SEELEY AVE | Owned by City | RS-3 RT-4 RS-3 RS-3 RS-3 RS-3 RS-3 RS-3 RS-3 RS-3 | 16 WEST ENGLEWOOD 16 WEST ENGLEWOOD 16 WEST ENGLEWOOD 16 ENGLEWOOD 16 WEST ENGLEWOOD 16 NEW CITY 16 ENGLEWOOD 16 NEW CITY 16 ENGLEWOOD 16 WEST ENGLEWOOD 16 WEST ENGLEWOOD 16 WEST ENGLEWOOD 16 WEST ENGLEWOOD | Unverified Unverified Unverified Unverified Unverified Verified Verified Verified Verified Unverified Unverified Unverified Unverified Unverified Unverified Unverified Partially Verified Partially Verified Unverified | 6/4/1967 |
| 20-20-115-036-0000 20-20-117-002-0000 20-20-20-040-0000 20-20-116-031-0000 20-19-207-002-0000 20-19-207-002-0000 20-19-207-002-0000 20-20-110-044-0000 20-20-110-044-0000 20-17-301-002-0000 20-17-301-002-0000 20-17-301-002-0000 20-17-301-002-0000 20-17-329-037-0000 20-20-203-0000 20-17-329-037-0000 20-17-217-026-0000 20-17-217-026-0000 20-17-217-026-0000 20-17-217-018-0000 20-17-318-018-0000 20-17-318-018-0000 20-17-321-018-0000 20-17-418-016-0000 20-17-418-016-0000 20-17-321-018-0000 20-17-321-018-0000 20-17-321-018-0000 20-17-321-018-0000 20-17-321-018-0000 20-17-321-018-0000 20-17-321-019-0000 20-17-321-019-0000 20-17-321-019-0000 20-17-321-019-0000 20-17-321-019-0000 20-17-321-019-0000 20-17-321-019-0000 20-19-108-026-0000 20-19-09-017-0000 20-19-108-035-0000 20-19-09-035-0000 20-19-108-017-0000 20-17-308-043-0000 | 6419 S JUSTINE ST 6530 S LOOMIS BLVD 6603 S JUSTINE ST 6232 S ABERDEEN ST 6640 S JUSTINE ST 1607 W 63RD ST 5830 S ELIZABETH ST 6719 S ABERDEEN ST 6452 S BISHOP ST 5219 S WOOD ST 5219 S WOOD ST 5245 S PEORIA ST 1523 W 59TH ST 1314 S ASHLAND AVE 6347 S CARPENTER ST 1324 W 63RD ST 1011 W 63RD ST 1011 W 63RD ST 5795 S MAY ST 5793 S ABERDEEN ST 5793 S ABERDEEN ST 5712 S LOOMIS BLVD 6618 S BISHOP ST 2124 W 68TH PL 6129 S ADA ST 6233 S ABERDEEN ST 6127 S ABERDEEN ST 6127 S ABERDEEN ST 6127 S ABERDEEN ST 6127 S ABERDEEN ST 6128 S ADA ST 6245 S LAFLIN ST 6426 S LAFLIN ST 6426 S LAFLIN ST 6426 S LAFLIN ST 6426 S LAFLIN ST 6435 S LAFLIN ST 6431 S SELLEY AVE 1134 W 65TH ST 1524 W 61ST ST | Owned by City | RS-3 RT-4 RS-3 RS-3 RS-3 RS-3 RS-3 RS-3 RS-3 RS-3 | 16 WEST ENGLEWOOD 16 WEST ENGLEWOOD 16 WEST ENGLEWOOD | Unverified Unverified Unverified Unverified Unverified Verified Verified Verified Verified Unverified Unverified Unverified Unverified Unverified Partially Verified Partially Verified Partially Verified Unverified Partially Verified Unverified Partially Verified Partially Verified Partially Verified Partially Verified Partially Verified Partially Verified | 6/4/1967 |
| 202-0115-036-0000 20-20-117-002-0000 20-20-107-002-0000 20-20-116-031-0000 20-19-207-002-0000 20-17-319-024-0000 20-20-402-007-0000 20-20-402-007-0000 20-20-110-044-0000 20-07-412-008-0000 20-17-213-024-0000 20-17-213-024-0000 20-17-230-0000 20-17-230-0000 20-17-329-037-0000 20-20-201-009-0000 20-17-217-026-0000 20-17-217-026-0000 20-17-218-0000 20-17-218-0000 20-17-218-0000 20-17-218-0000 20-17-218-0000 20-17-218-0000 20-17-218-0000 20-17-218-0000 20-17-218-0000 20-17-218-0000 20-17-218-0000 20-17-218-018-0000 20-17-218-018-0000 20-17-218-018-0000 20-17-218-018-0000 20-17-218-018-0000 20-17-218-018-0000 20-17-218-018-0000 20-17-18-018-0000 20-17-18-018-0000 20-17-18-018-0000 20-17-18-018-0000 20-17-18-018-0000 20-17-18-018-0000 20-17-18-018-0000 20-17-18-018-0000 20-17-18-018-0000 20-17-18-018-0000 20-17-18-018-0000 20-17-18-018-0000 20-17-18-0000 20-17-18-0000 20-17-18-0000 20-17-18-0000 20-17-18-0000 20-17-18-0000 20-17-308-043-0000 20-17-308-043-0000 20-17-308-043-0000 | 6419 S JUSTINE ST 6530 S LOOMIS BLVD 6603 S JUSTINE ST 6323 S ABERDEEN ST 6640 S JUSTINE ST 1607 W 63RD ST 5830 S ELIZABETH ST 6719 S ABERDEEN ST 6452 S BISHOP ST 5219 S WOOD ST 5219 S WOOD ST 52624 S PEORIA ST 1523 W 59TH ST 5314 S ASHLAND AVE 6347 S CARPENTER ST 1324 W 63RD ST 1101 W 63RD ST 1401 W 63RD ST 1507 S ABERDEEN ST 5759 S MAY ST 5759 S MAY ST 5737 S ABERDEEN ST 5731 S ABERDEEN ST 5732 S SAMS AND ST 5712 S LOOMIS BLVD 6618 S BISHOP ST 1214 W 63RT HD 6129 S ADA ST 6233 S ABERDEEN ST 5233 S ABERDEEN ST 5335 S ABERDEEN ST 5424 W 63RT HD 6129 S ADA ST 6245 S LAREMONT AVE 6445 S MAY ST 5804 S CARPENTER ST 6410 S HOYNE AVE 6445 S MAY ST 5804 S ABERDEEN ST 6426 S LAFLIN ST 6426 S LAFLIN ST 6426 S LAFLIN ST 6735 S PAULINA ST 6441 S SEELEY AVE 1134 W 59TH ST 1524 W 61ST ST 6101 S RACINE AVE | Owned by City | RS-3 RT-4 RS-3 RS-3 RS-3 RS-3 RS-3 RS-3 RS-3 RS-3 | 16 WEST ENGLEWOOD 16 NEW CITY 16 ENGLEWOOD 16 NEW CITY 16 ENGLEWOOD 16 WEST ENGLEWOOD 16 WEST ENGLEWOOD 16 WEST ENGLEWOOD 16 WEST ENGLEWOOD | Unverified Unverified Unverified Unverified Unverified Verified Verified Verified Verified Unverified Unverified Unverified Unverified Unverified Unverified Unverified Partially Verified Partially Verified Unverified Partially Verified Unverified | 6/4/1967 |
| 20-20-115-036-0000 20-20-117-002-0000 20-20-20-040-0000 20-20-116-031-0000 20-19-207-002-0000 20-17-130-024-0000 20-20-402-007-0000 20-20-110-044-0000 20-20-110-044-0000 20-17-213-024-0000 20-17-310-002-0000 20-17-310-002-0000 20-17-310-0000 20-17-310-0000 20-17-310-0000 20-17-310-0000 20-17-310-0000 20-17-310-0000 20-17-310-0000 20-17-310-0000 20-17-310-0000 20-17-310-0000 20-17-310-0000 20-17-310-0000 20-17-310-0000 20-17-310-0000 20-17-310-0000 20-17-310-0000 20-17-310-0000 20-17-310-0000 20-17-310-0000 20-17-310-0000 20-17-310-0000 20-17-310-0000 20-17-310-0000 20-17-310-0000 20-17-310-0000 20-17-310-0000 20-17-310-0000 20-17-310-0000 20-17-310-0000 20-17-310-0000 20-17-310-0000 20-17-310-0000 20-17-310-0000 20-17-310-0000 20-17-310-0000 20-17-310-0000 20-17-310-0000 20-17-310-0000 20-17-310-0000 20-17-310-0000 20-17-310-0000 20-17-310-0000 20-17-310-0000 20-17-310-0000 20-17-310-0000 20-17-310-0000 20-17-310-0000 20-17-310-0000 20-17-310-0000 20-17-310-0000 20-17-310-0000 20-17-310-0000 20-17-310-0000 | 6419 S JUSTINE ST 6530 S LOOMIS BLVD 6603 S JUSTINE ST 6323 S ABERDEEN ST 6640 S JUSTINE ST 1607 W 63RD ST 5830 S ELIZABETH ST 6719 S ABERDEEN ST 6412 S SHOP ST 5219 S WOOD ST 5219 S WOOD ST 5242 S PEORIA ST 1323 W 59TH ST 5314 S ASHLAND AVE 6347 S CARPENTER ST 1324 W 63RD ST 1101 W 63RD ST 1101 W 63RD ST 1101 W 63RD ST 1201 S MAY ST 5203 S ABERDEEN ST 5203 S ABERDEEN ST 5212 W 68TH PL 6129 S ADA ST 6233 S ABERDEEN ST 6212 S ABERDEEN ST 6210 S HOYNE AVE 6424 S CLAREMONT AVE 6424 S CLAREMONT AVE 6445 S MAY ST 5804 S CARPENTER ST 6410 S HOYNE AVE 6425 S LAFLIN ST 6426 S LAFLIN ST 6435 S PAULINA ST 6441 S SEELEY AVE 1134 W 59TH ST 1524 W 65TS ST 1610 S RACINE AVE 5759 S ELIZABETH ST | Owned by City | RS-3 RT-4 RS-3 RS-3 RS-3 RS-3 RS-3 RS-3 RS-3 RS-3 | 16 WEST ENGLEWOOD 16 MEST ENGLEWOOD 16 NEW CITY 16 ENGLEWOOD 16 WEST ENGLEWOOD 16 WEST ENGLEWOOD | Unverified Unverified Unverified Unverified Unverified Verified Verified Verified Verified Unverified Unverified Unverified Unverified Unverified Partially Verified Partially Verified Partially Verified Unverified Partially Verified Unverified Partially Verified Partially Verified Partially Verified Partially Verified Unverified | 6/4/1967 |
| 202-0115-036-0000 20-20-117-002-0000 20-20-107-002-0000 20-20-116-031-0000 20-19-207-002-0000 20-17-319-024-0000 20-20-402-007-0000 20-20-402-007-0000 20-20-110-044-0000 20-07-412-008-0000 20-17-213-024-0000 20-17-213-024-0000 20-17-230-0000 20-17-230-0000 20-17-329-037-0000 20-20-201-009-0000 20-17-217-026-0000 20-17-217-026-0000 20-17-218-0000 20-17-218-0000 20-17-218-0000 20-17-218-0000 20-17-218-0000 20-17-218-0000 20-17-218-0000 20-17-218-0000 20-17-218-0000 20-17-218-0000 20-17-218-0000 20-17-218-018-0000 20-17-218-018-0000 20-17-218-018-0000 20-17-218-018-0000 20-17-218-018-0000 20-17-218-018-0000 20-17-218-018-0000 20-17-18-018-0000 20-17-18-018-0000 20-17-18-018-0000 20-17-18-018-0000 20-17-18-018-0000 20-17-18-018-0000 20-17-18-018-0000 20-17-18-018-0000 20-17-18-018-0000 20-17-18-018-0000 20-17-18-018-0000 20-17-18-018-0000 20-17-18-0000 20-17-18-0000 20-17-18-0000 20-17-18-0000 20-17-18-0000 20-17-18-0000 20-17-308-043-0000 20-17-308-043-0000 20-17-308-043-0000 | 6419 S JUSTINE ST 6530 S LOOMIS BLVD 6603 S JUSTINE ST 6323 S ABERDEEN ST 6640 S JUSTINE ST 1607 W 63RD ST 5830 S ELIZABETH ST 6719 S ABERDEEN ST 6452 S BISHOP ST 5219 S WOOD ST 5219 S WOOD ST 52624 S PEORIA ST 1523 W 59TH ST 5314 S ASHLAND AVE 6347 S CARPENTER ST 1324 W 63RD ST 1101 W 63RD ST 1401 W 63RD ST 1507 S ABERDEEN ST 5759 S MAY ST 5737 S ABERDEEN ST 5731 S ABERDEEN ST 5731 S ABERDEEN ST 5732 S SAMS AND ST 12124 W 63RD ST 1214 W 63RD ST 1214 W 63RD ST 1214 W 63RT PL 6129 S ADA ST 6233 S ABERDEEN ST 5804 S CARPENTER ST 6410 S HOYNE AVE 6445 S MAY ST 5804 S CARPENTER ST 6410 S HOYNE AVE 6445 S MAY ST 5804 S ABERDEEN ST 5804 S ABERDEEN ST 6426 S LAFLIN ST 6426 S LAFLIN ST 6426 S LAFLIN ST 6426 S LAFLIN ST 6735 S PAULINA ST 6441 S SEELEY AVE 1134 W 59TH ST 1524 W 61ST ST 6101 S RACINE AVE | Owned by City | RS-3 RT-4 RS-3 RS-3 RS-3 RS-3 RS-3 RS-3 RS-3 RS-3 | 16 WEST ENGLEWOOD 16 NEW CITY 16 ENGLEWOOD 16 NEW CITY 16 ENGLEWOOD 16 WEST ENGLEWOOD 16 WEST ENGLEWOOD 16 WEST ENGLEWOOD 16 WEST ENGLEWOOD | Unverified Unverified Unverified Unverified Unverified Verified Verified Verified Verified Unverified Unverified Unverified Unverified Unverified Unverified Unverified Partially Verified Partially Verified Unverified Partially Verified Unverified | 6/4/1967 |

| 20-17-402-048-0000 | | | | | | |
|---------------------------------------------------------------------------------------------------------------------------------------------------------------------------------------------------------------------------------------------------------------------------------------------------------------------------------------------------------------------------------------------------------------------------------------------------------------------------------------------------------------------------------------------------------------------------------------------------------------------------------------------------------------------------------------------------------------------------------------------------------------------------------------------------------------------------------------------------------------------------------------------------------------------------------------------------------------------------------------------------------------------------------------------------------------------------------------------------------------------------------|--------------------------------------------------------------------------------------------------------------------------------------------------------------------------------------------------------------------------------------------------------------------------------------------------------------------------------------------------------------------------------------------------------------------------------------------------------------------------------------------------------------------------------------------------------------------------------------------------------------------------------------------------------------------------------------------------------------------------------------------------------------------------------------------------------------------------------------------------------------------------------------------------------------------------------------------------------------------------------------------------------------------------------------------------------------------------------------------------------------------------------------------------------------------------------------------------------------------------------------------------------------------------------------------------------------------------------------------------------------------------------------------------------------------------------------------------------------------------------------------------------------------------------------------------------------------------------------------------------------------------------------------------------------------------------------------------------------------------------------------------------------------------------------------------------------------------------------------------------------------------------------------------------------------------------------------------------------------------------------------------------------------------------------------------------------------------------------------------------------------------------|--------------------------------------------------------------------------------------------------------------------------------------------------------------------------------------------------------------------------------------------------------------------------------------------------------------------------------------------------------------------------------------------------------------------------------------------------------------------------------------------------------------------------------------------------------------------------------------------------------------------------------------------------------------------------------------------------------------------------------------------------------------------------------------------------------------------------------------------------------------------------------------------------------------------------------------------------------------------------------------------------------------------------------------------------------------------------------------------------------------------------------------------------------------------------------------------------------------------------------------------------------------------------------------------------------------------------------------------------------------------------------------------------------------------------------------------------------------------------------------------------------------------------------------------------------------------------------------------------------------------------------------------------------------------------------------------------------------------------------------------------------------------------------------------------------------------------------------------------------------------------------------------------------------------------------------------------------------------------------------------------------------------------------------------------------------------------------------------------------------------------------|--------------------------------------------------------------------------------------------------------------------------------------|-------------------------------------------------------------------------------------------------------------------------------------------------------------------------------------------------------------------------------------------------------------------------------------------------------------------------------------------------------------------------------------------------------------------------------------------------------------------------------------------------------------------------------------------------------------------------------------------------------------------------------------------------------------------------------------------------------------------------------------------------------------------------------------------------------------------------------------------------------------------------------------------------------------------------------------------------------------------------------------------------------------------------------------------------------------------------------------------------------------------------------------------------------------------------------------------------------------------------------------------------------------------------------------------------------------------------------------------------------------------------------------------------------------------------------------------------------------------------------------------------------------------------------------------------------------------------------------------------------------------------------|--------------------------------------------------------------------------------------------------------------------------------------------------------------------------------------------------------------------------------------------------------------------------------------------------------------------------------------------------------------------------------------------------------------------------------------------------------------------------------------------------------------------------------------------------------------------------------------------------------------------------------------------------------------------------------------------------------------------------------------------------------------------------------------------------------------------------------------------------------------------------------------------------------------------------------------------------------------------------------------------------------------------------------------------------------------------------------------------------------------------------------------------------------------------------------------------------------------------------------------------------------------------------------------------------------------------------------------------------------------------------------------------------------------------------------------------------------------------------------------------------------------------------------------------------------------------------------------------------------------------------------------------------------------------------------------------------------------------------------------------------------------------------------------------------------------------------------------------------------------------------------------------------------------------------------------------------------------------------------------------------------------------------------------------------------------------------------------------------------------------------------|-----------------------|
| | 5910 S CARPENTER ST | Owned by City - | B3-1 | 16 ENGLEWOOD | Unverified - | _ |
| 20-19-102-031-0000 | 6324 S BELL AVE | Owned by City - | RS-2 | 16 CHICAGO LAWN | Partially Verified - | |
| 20-17-208-012-0000 | 5629 S RACINE AVE | Owned by City - | RS-3 | 16 ENGLEWOOD | Partially Verified - | |
| 20-17-332-030-0000 | 1220 W 63RD ST | Owned by City - | C1-2 | 16 WEST ENGLEWOOD | Unverified - | |
| 20-20-102-038-0000 | 6342 S BISHOP ST | Owned by City - | RS-3 | 16 WEST ENGLEWOOD | Partially Verified - | |
| 20-17-310-002-0000 | 6003 S LAFLIN ST | Owned by City - | RS-3 | 16 WEST ENGLEWOOD | Unverified - | |
| 20-17-308-042-0000 | 1536 W 61ST ST | Owned by City - | RS-3 | 16 WEST ENGLEWOOD 16 WEST ENGLEWOOD | Partially Verified - Unverified - | - |
| 20-17-304-035-0000 20-17-218-046-0000 | 5930 S ADA ST 5754 S CARPENTER ST | Owned by City - Owned by City - | RS-3 RS-3 | 16 ENGLEWOOD | Unverified - | - |
| 20-20-400-009-0000 | 6721 S RACINE AVE | Owned by City - | RS-3 | 16 ENGLEWOOD | Unverified - | |
| 20-18-431-012-0000 | 6231 S MARSHFIELD AVE | Owned by City - | RS-3 | 16 WEST ENGLEWOOD | Unverified - | - |
| 20-19-313-013-0000 | 6831 S BELL AVE | Owned by City - | M1-1 | 16 CHICAGO LAWN | Unverified - | - |
| 20-07-419-031-0000 | 5316 S WOOD ST | Owned by City - | RS-3 | 16 NEW CITY | Unverified - | |
| 20-17-119-017-0000 | 5741 S BISHOP ST | Owned by City - | RS-3 | 16 WEST ENGLEWOOD | Unverified - | |
| 20-20-400-025-0000 | 6726 S MAY ST | Owned by City - | RS-3 | 16 ENGLEWOOD | Partially Verified - | - |
| 20-17-107-016-0000 | 5535 S ELIZABETH ST | Owned by City - | RS-3 | 16 WEST ENGLEWOOD | Unverified - | |
| 20-16-112-003-0000 20-19-402-023-0000 | 5706 S HALSTED ST 6745 S WOLCOTT AVE | Owned by City - Owned by City - | C1-2 RS-3 | 16 ENGLEWOOD 16 WEST ENGLEWOOD | Partially Verified - Partially Verified - | - |
| 20-07-418-029-0000 | 5312 S HONORE ST | Owned by City - | RS-3 | 16 NEW CITY | Unverified - | _ |
| 20-17-425-041-0000 | 1104 W 63RD ST | Owned by City - | C1-2 | 16 ENGLEWOOD | Unverified - | _ |
| 20-18-215-025-0000 | 5606 S ASHLAND AVE | Owned by City - | B3-2 | 16 WEST ENGLEWOOD | Unverified - | - |
| 20-17-316-028-0000 | 6128 S JUSTINE ST | Owned by City - | RS-3 | 16 WEST ENGLEWOOD | Unverified - | |
| 20-17-123-040-0000 | 5746 S RACINE AVE | Owned by City - | B1-1 | 16 WEST ENGLEWOOD | Unverified - | - |
| 20-20-110-037-0000 | 6434 S BISHOP ST | Owned by City - | RS-3 | 16 WEST ENGLEWOOD | Unverified - | |
| 20-17-115-014-0000 20-20-201-049-0000 | 5633 S ELIZABETH ST 1110 W 64TH ST | Owned by City - | RS-3 RS-3 | 16 WEST ENGLEWOOD 16 ENGLEWOOD | Unverified - Unverified - | - |
| 20-17-402-016-0000 | 5929 S ABERDEEN ST | Owned by City - Owned by City - | RS-3 | 16 ENGLEWOOD | Unverified - | |
| 20-07-409-046-0000 | 5254 S WOLCOTT AVE | Owned by City - | RS-3 | 16 NEW CITY | Unverified - | - |
| 20-07-415-016-0000 | 5241 S MARSHFIELD AVE | Owned by City - | RS-3 | 16 NEW CITY | Unverified - | |
| 20-17-202-020-0000 | 5516 S CARPENTER ST | Owned by City - | RS-3 | 16 ENGLEWOOD | Unverified - | - |
| 20-20-109-010-0000 | 6423 S JUSTINE ST | Owned by City - | RS-3 | 16 WEST ENGLEWOOD | Unverified - | |
| 20-07-417-044-0000 | 5348 S WOLCOTT AVE | Owned by City - | RS-3 | 16 NEW CITY | Unverified - | - |
| 20-07-420-004-0000 | 5339 S WOOD ST | Owned by City - | RS-3 | 16 NEW CITY | Unverified - | - |
| 20-20-103-014-0000 | 6327 S BISHOP ST | Owned by City - | RS-3 | 16 WEST ENGLEWOOD | Unverified - | - |
| 20-20-209-019-0000 20-19-107-038-0000 | 6449 S MAY ST 6346 S DAMEN AVE | Owned by City - Owned by City - | RS-3 RS-3 | 16 ENGLEWOOD 16 WEST ENGLEWOOD | Partially Verified - Unverified - | - |
| 20-19-107-038-0000 | 5129 S WINCHESTER AVE | Owned by City - | RS-3 | 16 NEW CITY | Unverified - | · - |
| 20-07-425-001-0000 | 5401 S WINCHESTER AVE | Owned by City - | RS-3 | 16 NEW CITY | Unverified - | - |
| 20-17-230-024-0000 | 5840 S GREEN ST | Owned by City - | M1-1 | 16 ENGLEWOOD | Unverified - | |
| 20-17-426-003-0000 | 6207 S ABERDEEN ST | Owned by City - | RS-3 | 16 ENGLEWOOD | Unverified - | |
| 20-20-210-043-0000 | 6456 S CARPENTER ST | Owned by City - | RS-3 | 16 ENGLEWOOD | Unverified - | |
| 20-17-425-021-0000 | 6210 S ABERDEEN ST | Owned by City - | RS-3 | 16 ENGLEWOOD | Unverified - | |
| 20-17-402-026-0000 | 5953 S ABERDEEN ST | Owned by City - | RS-3 | 16 ENGLEWOOD | Unverified - | |
| 20-17-303-019-0000 20-07-410-037-0000 | 5918 S LOOMIS BLVD 5238 S HONORE ST | Owned by City - Owned by City - | RS-3 RS-3 | 16 WEST ENGLEWOOD 16 NEW CITY | Unverified - Unverified - | - |
| 20-20-202-039-0000 | 6321 S ABERDEEN ST | Owned by City - | RS-3 | 16 ENGLEWOOD | Unverified - | |
| 20-17-402-015-0000 | 5923 S ABERDEEN ST | Owned by City - | RS-3 | 16 ENGLEWOOD | Partially Verified - | _ |
| 20-19-207-009-0000 | 6341 S MARSHFIELD AVE | Owned by City - | RS-3 | 16 WEST ENGLEWOOD | Unverified - | |
| 20-17-417-010-0000 | 6119 S MAY ST | Owned by City - | RS-3 | 16 ENGLEWOOD | Unverified - | |
| 20-17-403-029-0000 | 5920 S MORGAN ST | Owned by City - | RS-3 | 16 ENGLEWOOD | Partially Verified - | - |
| 20-07-417-012-0000 | 5329 S WINCHESTER AVE | Owned by City - | RS-3 | 16 NEW CITY | Unverified - | |
| 20-20-202-011-0000 20-07-417-048-0000 | 6321 S ABERDEEN ST 5358 S WOLCOTT AVE | Owned by City - Owned by City - | RS-3 RS-3 | 16 ENGLEWOOD 16 NEW CITY | Unverified - Unverified - | - |
| 20-07-417-048-0000 | 5232 S WOLCOTT AVE | Owned by City - | RS-3 | 16 NEW CITY | Unverified - | |
| 20-20-203-010-0000 | 6323 S CARPENTER ST | Owned by City - | RS-3 | 16 ENGLEWOOD | Unverified - | - |
| 20-17-122-030-0000 | 5716 S ELIZABETH ST | Owned by City - | RS-3 | 16 WEST ENGLEWOOD | Unverified - | |
| | | | RS-3 | 16 ENGLEWOOD | Partially Verified - | - |
| 20-20-225-043-0000 | 1101 W MARQUETTE RD | Owned by City - | | | | |
| 20-17-400-028-0000 | 5959 S RACINE AVE | Owned by City - | RS-3 | 16 ENGLEWOOD | Partially Verified - | - |
| 20-17-400-028-0000 20-17-403-005-0000 | 5959 S RACINE AVE 1009 W 59TH ST | Owned by City - Owned by City - | B3-1 | 16 ENGLEWOOD | Unverified - | - - |
| 20-17-400-028-0000 20-17-403-005-0000 20-18-431-003-0000 | 5959 S RACINE AVE 1009 W 59TH ST 6207 S MARSHFIELD AVE | Owned by City - Owned by City - Owned by City - | B3-1 RS-3 | 16 ENGLEWOOD 16 WEST ENGLEWOOD | Unverified - Unverified - | - - - |
| 20-17-400-028-0000 20-17-403-005-0000 20-18-431-003-0000 20-17-304-005-0000 | 5959 S RACINE AVE 1009 W 59TH ST 6207 S MARSHFIELD AVE 1345 W 59TH ST | Owned by City - Owned by City - Owned by City - Owned by City - | B3-1 RS-3 RS-3 | 16 ENGLEWOOD 16 WEST ENGLEWOOD 16 WEST ENGLEWOOD | Unverified - Unverified - Partially Verified - | - - - - - |
| 20-17-400-028-0000 20-17-403-005-0000 20-18-431-003-0000 20-17-304-005-0000 20-17-301-004-0000 | 5959 S RACINE AVE 1009 W 59TH ST 6207 S MARSHFIELD AVE 1345 W 59TH ST 1517 W 59TH ST | Owned by City - | B3-1 RS-3 RS-3 B3-1 | 16 ENGLEWOOD 16 WEST ENGLEWOOD 16 WEST ENGLEWOOD 16 WEST ENGLEWOOD | Unverified - Unverified - Partially Verified - Partially Verified - | |
| 20-17-400-028-0000 20-17-403-005-0000 20-18-431-003-0000 20-17-304-005-0000 | 5959 S RACINE AVE 1009 W 59TH ST 6207 S MARSHFIELD AVE 1345 W 59TH ST | Owned by City - Owned by City - Owned by City - Owned by City - | B3-1 RS-3 RS-3 | 16 ENGLEWOOD 16 WEST ENGLEWOOD 16 WEST ENGLEWOOD | Unverified - Unverified - Partially Verified - | |
| 20-17-400-028-0000 20-17-403-005-0000 20-18-431-003-0000 20-17-304-005-0000 20-17-301-004-0000 20-19-316-042-0000 | 5959 S RACINE AVE 1009 W 59TH ST 6207 S MARSHFIELD AVE 1345 W 59TH ST 1517 W 59TH ST 2006 W 68TH PL | Owned by City - | B3-1 RS-3 RS-3 B3-1 RS-2 | 16 ENGLEWOOD 16 WEST ENGLEWOOD 16 WEST ENGLEWOOD 16 WEST ENGLEWOOD 16 WEST ENGLEWOOD | Unverified - Unverified - Partially Verified - Partially Verified - Unverified - | |
| 20-17-400-028-0000 20-17-403-005-0000 20-17-403-005-0000 20-17-304-005-0000 20-17-301-004-0000 20-19-316-042-0000 20-17-226-027-0000 20-19-207-004-0000 20-20-408-026-0000 | 5959 S RACINE AVE 1009 W 59TH ST 6207 S MARSHFIELD AVE 1345 W 59TH ST 1517 W 59TH ST 2006 W 68TH PL 5832 S CARPENTER ST 6321 S MARSHFIELD AVE 6816 S MAY ST | Owned by City | B3-1 RS-3 RS-3 B3-1 RS-2 RS-3 RS-3 | 16 ENGLEWOOD 16 WEST ENGLEWOOD 16 WEST ENGLEWOOD 16 WEST ENGLEWOOD 16 ENGLEWOOD 16 ENGLEWOOD 16 ENGLEWOOD 16 ENGLEWOOD 16 ENGLEWOOD | Unverified - Unverified - Partially Verified - Punverified - Unverified - Unverified - Unverified - Partially Verified - | |
| 20-17-400-028-0000 20-17-403-005-0000 20-18-431-003-0000 20-17-304-005-0000 20-17-301-004-0000 20-17-26-042-0000 20-17-26-027-0000 20-19-207-004-0000 20-12-04-08-026-0000 20-17-211-012-0000 | 5959 S RACINE AVE 1009 W 59TH ST 6207 S MARSHFIELD AVE 1345 W 59TH ST 1517 W 59TH ST 2006 W 68TH PL 5832 S CARPENTER ST 6321 S MARSHFIELD AVE 6816 S MAY ST 5631 S CARPENTER ST | Owned by City | B3-1 RS-3 RS-3 B3-1 RS-2 RS-3 RS-3 RS-3 | 16 ENGLEWOOD 16 WEST ENGLEWOOD 16 WEST ENGLEWOOD 16 WEST ENGLEWOOD 16 WEST ENGLEWOOD 16 ENGLEWOOD 16 ENGLEWOOD 16 ENGLEWOOD 16 ENGLEWOOD 16 ENGLEWOOD | Unverified Unverified - Partially Verified - Partially Verified - Unverified - Unverified - Unverified - Partially Verified - Unverified - Unverified - | |
| 20-17-400-028-0000 20-17-403-005-0000 20-18-431-003-0000 20-17-304-005-0000 20-17-301-004-0000 20-19-316-042-0000 20-19-207-004-0000 20-20-408-026-0000 20-17-216-1012-0000 20-17-417-012-0000 | 5959 S RACINE AVE 1009 W 59TH ST 6207 S MARSHFIELD AVE 1345 W 59TH ST 1517 W 59TH ST 2006 W 68TH PL 5832 S CARPENTER ST 6321 S MARSHFIELD AVE 6816 S MAY ST 6311 S CARPENTER ST 6119 S MAY ST | Owned by City | B3-1 RS-3 RS-3 B3-1 RS-2 RS-3 RS-3 RS-3 RS-3 | 16 ENGLEWOOD 16 WEST ENGLEWOOD 16 WEST ENGLEWOOD 16 WEST ENGLEWOOD 16 WEST ENGLEWOOD 16 ENGLEWOOD | Unverified - Unverified - Partially Verified - Unverified - Unverified - Unverified - Partially Verified - Partially Verified - Unverified - Unverified - Unverified - Unverified - | |
| 20-17-400-028-0000 20-17-403-005-0000 20-17-403-005-0000 20-17-304-005-0000 20-17-301-004-0000 20-17-216-042-0000 20-17-226-027-0000 20-17-211-012-0000 20-17-211-012-0000 20-17-308-001-0000 | 5959 S RACINE AVE 1009 W 59TH ST 6207 S MARSHFIELD AVE 1345 W 59TH ST 1517 W 59TH ST 2006 W 68TH PL 5832 S CARPENTER ST 6321 S MARSHFIELD AVE 6816 S MAY ST 5631 S CARPENTER ST 6149 S MAY ST 6001 S ASHLAND AVE | Owned by City | B3-1 RS-3 RS-3 B3-1 RS-2 RS-3 RS-3 RS-3 RS-3 RS-3 C1-2 | 16 ENGLEWOOD 16 WEST ENGLEWOOD 16 WEST ENGLEWOOD 16 WEST ENGLEWOOD 16 ENGLEWOOD | Unverified - Partially Verified - Partially Verified - Unverified - Unverified - Unverified - Partially Verified - Unverified - | |
| 20-17-400-028-0000 20-17-403-005-0000 20-18-431-003-0000 20-17-304-005-0000 20-17-301-004-0000 20-17-26-042-0000 20-17-26-027-004-0000 20-17-211-012-0000 20-17-417-022-0000 20-17-308-001-0000 20-17-308-001-0000 | 5959 S RACINE AVE 1009 W 59TH ST 6207 S MARSHFIELD AVE 1345 W 59TH ST 1517 W 59TH ST 2006 W 68TH PL 5832 S CARPENTER ST 6321 S MARSHFIELD AVE 6816 S MAY ST 5631 S CARPENTER ST 6149 S MAY ST 6101 S ASHLAND AVE 1152 W 61ST ST | Owned by City | B3-1 RS-3 RS-3 B3-1 RS-2 RS-3 RS-3 RS-3 RS-3 | 16 ENGLEWOOD 16 WEST ENGLEWOOD 16 WEST ENGLEWOOD 16 WEST ENGLEWOOD 16 WEST ENGLEWOOD 16 WEST ENGLEWOOD 16 WEST ENGLEWOOD 16 WEST ENGLEWOOD | Unverified - Partially Verified - Partially Verified - Unverified - | |
| 20-17-400-028-0000 20-17-403-005-0000 20-17-403-005-0000 20-17-304-005-0000 20-17-301-004-0000 20-17-216-042-0000 20-17-226-027-0000 20-17-211-012-0000 20-17-211-012-0000 20-17-308-001-0000 | 5959 S RACINE AVE 1009 W 59TH ST 6207 S MARSHFIELD AVE 1345 W 59TH ST 1517 W 59TH ST 2006 W 68TH PL 5832 S CARPENTER ST 6321 S MARSHFIELD AVE 6816 S MAY ST 5631 S CARPENTER ST 6149 S MAY ST 6001 S ASHLAND AVE | Owned by City | B3-1 RS-3 RS-3 B3-1 RS-2 RS-3 RS-3 RS-3 RS-3 RS-3 RS-3 RS-3 | 16 ENGLEWOOD 16 WEST ENGLEWOOD 16 WEST ENGLEWOOD 16 WEST ENGLEWOOD 16 ENGLEWOOD | Unverified - Partially Verified - Partially Verified - Unverified - Unverified - Unverified - Partially Verified - Unverified - | |
| 20-17-400-028-0000 20-17-403-005-0000 20-18-431-003-0000 20-17-304-005-0000 20-17-301-004-0000 20-19-316-042-0000 20-19-207-004-0000 20-20-408-026-0000 20-17-211-012-0000 20-17-308-001-0000 20-17-417-022-0000 20-17-409-0000 20-17-409-0000 | 5959 S RACINE AVE 1009 W 59TH ST 6207 S MARSHFIELD AVE 1345 W 59TH ST 1517 W 59TH ST 2006 W 68TH PL 5832 S CARPENTER ST 6321 S MARSHFIELD AVE 6816 S MAY ST 6315 C CARPENTER ST 6149 S MAY ST 6001 S ASHLAND AVE 1152 W 6157 ST 6018 S ABERDEEN ST | Owned by City | B3-1 RS-3 RS-3 B3-1 RS-2 RS-3 RS-3 RS-3 RS-3 RS-3 RS-3 RS-3 RS-3 | 16 ENGLEWOOD 16 WEST ENGLEWOOD 16 WEST ENGLEWOOD 16 WEST ENGLEWOOD 16 WEST ENGLEWOOD 16 ENGLEWOOD | Unverified - Partially Verified - Partially Verified - Unverified - Un | |
| 20-17-400-028-0000 20-17-403-005-0000 20-18-431-003-0000 20-17-304-005-0000 20-17-301-004-0000 20-19-316-042-0000 20-19-207-004-0000 20-20-408-026-0000 20-17-211-012-0000 20-17-417-022-0000 20-17-417-022-0000 20-17-419-0000 20-17-409-0000 20-17-409-0000 20-17-409-0000 20-17-409-0000 20-17-409-0000 20-17-409-0000 20-17-100-011-0000 | 5959 S RACINE AVE 1009 W 59TH ST 6207 S MARSHFIELD AVE 1345 W 59TH ST 1517 W 59TH ST 1517 W 59TH ST 2006 W 68TH PL 5832 S CARPENTER ST 6321 S MARSHFIELD AVE 6816 S MAY ST 5631 S CARPENTER ST 6149 S MAY ST 6001 S ASHLAND AVE 1152 W 615T ST 6018 S ABERDEEN ST 6435 S HOYNE AVE 5121 S JUSTINE ST 5539 S ASHLAND AVE | Owned by City | B3-1 R5-3 R5-3 B3-1 R5-2 R5-3 R5-3 R5-3 R5-3 R5-3 R5-3 R5-3 R5-3 | 16 ENGLEWOOD 16 WEST ENGLEWOOD 16 WEST ENGLEWOOD 16 WEST ENGLEWOOD 16 WEST ENGLEWOOD 16 NEW CITY 16 WEST ENGLEWOOD | Unverified - Partially Verified - Partially Verified - Unverified - Partially Verified - Partia | |
| 20-17-400-028-0000 20-17-403-005-0000 20-18-431-003-0000 20-17-304-005-0000 20-17-301-004-0000 20-17-301-004-0000 20-19-316-042-0000 20-19-207-004-0000 20-19-207-004-0000 20-17-211-012-0000 20-17-417-022-0000 20-17-408-026-0000 20-17-408-0000 20-17-408-0000 20-17-409-026-0000 20-19-113-013-0000 20-08-301-014-0000 20-19-113-013-0000 20-19-113-013-0000 20-19-113-013-0000 20-19-113-013-0000 20-19-113-013-0000 20-19-113-013-0000 | 5959 S RACINE AVE 1009 W 59TH ST 6207 S MARSHFIELD AVE 1345 W 59TH ST 1517 W 59TH ST 1517 W 59TH ST 2006 W 68TH PL 5832 S CARPENTER ST 6321 S MARSHFIELD AVE 6816 S MAY ST 5631 S CARPENTER ST 6149 S MAY ST 6001 S ASHLAND AVE 1152 W 61ST ST 6018 S ABERDEEN ST 6435 S HOYNE AVE 5121 S JUSTINE ST 5539 S ASHLAND AVE 6608 S DAMEN AVE | Owned by City | B3-1 RS-3 RS-3 B3-1 RS-2 RS-3 RS-3 RS-3 RS-3 C1-2 RS-3 RS-3 RS-3 RS-3 RS-3 RS-3 | 16 ENGLEWOOD 16 WEST ENGLEWOOD 16 WEST ENGLEWOOD 16 WEST ENGLEWOOD 16 WEST ENGLEWOOD 16 WEST ENGLEWOOD 16 WEST ENGLEWOOD 16 WEST ENGLEWOOD 16 ENGLEWOOD 16 ENGLEWOOD 16 ENGLEWOOD 16 ENGLEWOOD 16 WEST ENGLEWOOD | Unverified - Partially Verified - Partially Verified - Unverified - | |
| 20-17-400-028-0000 20-17-403-005-0000 20-18-431-003-0000 20-17-304-005-0000 20-17-301-004-0000 20-17-301-004-0000 20-17-226-027-0000 20-19-207-004-0000 20-17-211-012-0000 20-17-417-022-0000 20-17-408-001-0000 20-17-408-010-0000 20-17-408-010-0000 20-17-100-011-0000 20-17-100-011-0000 20-17-100-011-0000 20-17-100-011-0000 20-19-113-012-05-0000 20-19-113-012-05-0000 20-19-12-025-0000 20-19-12-025-0000 | 5959 S RACINE AVE 1009 W 59TH ST 6207 S MARSHFIELD AVE 1345 W 59TH ST 1517 W 59TH ST 1517 W 59TH ST 2006 W 68TH PL 5832 S CARPENTER ST 6321 S MARSHFIELD AVE 6816 S MAY ST 5631 S CARPENTER ST 6149 S MAY ST 6001 S ASHLAND AVE 1152 W 61ST ST 6018 S ABRODEN ST 6435 S HOYNE AVE 5121 S JUSTINE ST 5539 S ASHLAND AVE 5302 S ASHLAND AVE | Owned by City | B3-1 R5-3 B3-1 R5-2 R5-3 R5-3 R5-3 R5-3 C1-2 R5-3 R5-3 R5-3 R5-3 R5-3 R5-3 R5-3 R5-3 | 16 ENGLEWOOD 16 WEST ENGLEWOOD 16 WEST ENGLEWOOD 16 ENGLEWOOD 16 ENGLEWOOD 16 ENGLEWOOD 16 WEST ENGLEWOOD 16 WEST ERGLEWOOD 16 NEW CITY 16 WEST ENGLEWOOD 16 MEST ENGLEWOOD 16 NEST ENGLEWOOD 16 NEST ENGLEWOOD 16 NEST ENGLEWOOD 16 NEST ENGLEWOOD 16 MEST ENGLEWOOD 16 WEST ENGLEWOOD 16 NEST ENGLEWOOD | Unverified - Partially Verified - Partially Verified - Unverified - Un | |
| 20-17-400-028-0000 20-17-403-005-0000 20-17-403-005-0000 20-17-304-005-0000 20-17-301-004-0000 20-19-316-042-0000 20-19-316-042-0000 20-19-207-004-0000 20-19-207-004-0000 20-17-211-012-0000 20-17-410-702-0000 20-17-408-0000 20-17-408-0000 20-19-113-013-0000 20-19-113-013-0000 20-19-113-013-0000 20-19-113-013-0000 20-19-113-013-0000 20-19-129-025-0000 20-17-423-026-0000 20-17-222-023-0000 | 5959 S RACINE AVE 1009 W 59TH ST 1207 S MARSHFIELD AVE 1345 W 59TH ST 1517 W 59TH ST 1517 W 59TH ST 2006 W 68TH PL 5832 S CARPENTER ST 6321 S MARSHFIELD AVE 6816 S MAY ST 5631 S CARPENTER ST 6315 S CARPENTER ST 6149 S MAY ST 6001 S ASHLAND AVE 1152 W 615T ST 60018 S ABENDEEN ST 6435 S HOYNE AVE 5121 S JUSTINE ST 5539 S ASHLAND AVE 6608 S DAMEN AVE 5302 S ASHLAND AVE 5714 S GREEN ST | Owned by City | B3-1 R5-3 B3-1 R5-2 R5-3 R5-3 R5-3 R5-3 R5-3 R5-3 R5-3 R5-3 | 16 ENGLEWOOD 16 WEST ENGLEWOOD 16 WEST ENGLEWOOD 16 WEST ENGLEWOOD 16 NEW CITY 16 WEST ENGLEWOOD 16 NEW CITY 16 ENGLEWOOD 16 NEW CITY 16 ENGLEWOOD | Unverified - Partially Verified - Partially Verified - Unverified - Un | |
| 20-17-400-028-0000 20-17-403-005-0000 20-17-403-005-0000 20-17-304-005-0000 20-17-304-005-0000 20-17-301-004-0000 20-17-226-027-0000 20-17-226-027-0000 20-17-211-012-0000 20-17-211-012-0000 20-17-417-022-0000 20-17-408-026-0000 20-17-408-026-0000 20-17-1308-001-0000 20-17-1308-001-0000 20-17-100-011-0000 20-17-100-011-0000 20-17-100-011-0000 20-17-22-020000 20-17-22-02-0000 20-17-22-02-0000 20-17-22-02-0000 20-17-22-02-0000 20-17-22-02-0000 20-17-22-02-0000 20-17-22-02-0000 | 5959 S RACINE AVE 1009 W 59TH ST 6207 S MARSHFIELD AVE 1345 W 59TH ST 1517 W 59TH ST 1517 W 59TH ST 2006 W 68TH PL 5832 S CARPENTER ST 6321 S MARSHFIELD AVE 6816 S MAY ST 5631 S CARPENTER ST 6149 S MAY ST 6001 S ASHLAND AVE 1152 W 61ST ST 6018 S ABERDEEN ST 6435 S HOYNE AVE 5121 S JUSTINE ST 5539 S ASHLAND AVE 5302 S ASHLAND AVE | Owned by City | B3-1 RS-3 B3-1 RS-2 RS-3 RS-3 RS-3 RS-3 RS-3 RS-3 RS-3 RS-3 | 16 ENGLEWOOD 16 WEST ENGLEWOOD 16 WEST ENGLEWOOD 16 NEW CITY 16 ENGLEWOOD 16 NEW CITY 16 ENGLEWOOD 16 ENGLEWOOD 16 ENGLEWOOD 16 ENGLEWOOD 16 ENGLEWOOD | Unverified - Partially Verified - Partially Verified - Unverified - Un | |
| 20-17-400-028-0000 20-17-403-005-0000 20-18-431-003-0000 20-17-304-005-0000 20-17-301-004-0000 20-17-301-004-0000 20-17-226-027-0000 20-19-207-004-0000 20-17-211-012-0000 20-17-417-022-0000 20-17-417-022-0000 20-17-408-001-0000 20-17-408-01-0000 20-17-408-01-0000 20-17-408-01-0000 20-17-100-011-0000 20-17-100-011-0000 20-17-122-023-0000 20-17-222-023-0000 20-17-222-023-0000 20-17-212-014-0000 20-19-1129-014-0000 | 5959 S RACINE AVE 1009 W 59TH ST 1207 S MARSHFIELD AVE 1345 W 59TH ST 1517 W 59TH ST 1517 W 59TH ST 2006 W 68TH PL 5832 S CARPENTER ST 6321 S MARSHFIELD AVE 6816 S MAY ST 5631 S CARPENTER ST 6315 S CARPENTER ST 6149 S MAY ST 6001 S ASHLAND AVE 1152 W 615T ST 60018 S ABENDEEN ST 6435 S HOYNE AVE 5121 S JUSTINE ST 5539 S ASHLAND AVE 6608 S DAMEN AVE 5302 S ASHLAND AVE 5714 S GREEN ST | Owned by City | B3-1 R5-3 B3-1 R5-2 R5-3 R5-3 R5-3 R5-3 R5-3 R5-3 R5-3 R5-3 | 16 ENGLEWOOD 16 WEST ENGLEWOOD 16 WEST ENGLEWOOD 16 WEST ENGLEWOOD 16 NEW CITY 16 WEST ENGLEWOOD 16 NEW CITY 16 ENGLEWOOD 16 NEW CITY 16 ENGLEWOOD | Unverified - Partially Verified - Partially Verified - Unverified - Un | |
| 20-17-400-028-0000 20-17-403-005-0000 20-17-403-005-0000 20-17-304-005-0000 20-17-304-005-0000 20-17-301-004-0000 20-17-226-027-0000 20-17-226-027-0000 20-17-211-012-0000 20-17-211-012-0000 20-17-417-022-0000 20-17-408-026-0000 20-17-408-026-0000 20-17-1308-001-0000 20-17-1308-001-0000 20-17-100-011-0000 20-17-100-011-0000 20-17-100-011-0000 20-17-22-020000 20-17-22-02-0000 20-17-22-02-0000 20-17-22-02-0000 20-17-22-02-0000 20-17-22-02-0000 20-17-22-02-0000 20-17-22-02-0000 | 5959 S RACINE AVE 1009 W 59TH ST 6207 S MARSHFIELD AVE 1345 W 59TH ST 1517 W 59TH ST 1517 W 59TH ST 2006 W 68TH PL 5832 S CARPENTER ST 6321 S MARSHFIELD AVE 6816 S MAY ST 5631 S CARPENTER ST 6149 S MAY ST 6001 S ASHLAND AVE 1152 W 61ST ST 6018 S ABRODEN ST 643S H ORYNE AVE 5121 S JUSTINE ST 5539 S ASHLAND AVE 5302 S ASHLAND AVE 5302 S ASHLAND AVE 5314 S GREEN ST 1036 W 69TH ST 6638 S DAMEN AVE 5714 S GREEN ST | Owned by City | B3-1 RS-3 B3-1 RS-2 RS-3 RS-3 RS-3 RS-3 RS-3 RS-3 RS-3 RS-3 | 16 ENGLEWOOD 16 WEST ENGLEWOOD 16 ENGLEWOOD 16 ENGLEWOOD 16 ENGLEWOOD 16 ENGLEWOOD 16 ENGLEWOOD 16 WEST ENGLEWOOD 16 WEST ENGLEWOOD 16 ENGLEWOOD 16 ENGLEWOOD 16 WEST ENGLEWOOD 16 WEST ENGLEWOOD 16 NEST ENGLEWOOD 16 NEST ENGLEWOOD 16 NEST ENGLEWOOD 16 WEST ENGLEWOOD 16 NEST ENGLEWOOD 16 NEST ENGLEWOOD 16 NEST ENGLEWOOD 16 NEST ENGLEWOOD 16 ENGLEWOOD 16 ENGLEWOOD 16 ENGLEWOOD 16 ENGLEWOOD 16 WEST ENGLEWOOD | Unverified - Partially Verified - Partially Verified - Unverified - Un | |
| 20-17-400-028-0000 20-17-403-005-0000 20-18-431-003-0000 20-17-304-005-0000 20-17-301-004-0000 20-17-301-004-0000 20-17-226-027-0000 20-19-207-004-0000 20-17-226-027-0000 20-17-417-022-0000 20-17-417-022-0000 20-17-408-001-0000 20-17-408-01-0000 20-17-408-01-0000 20-17-100-011-0000 20-17-100-011-0000 20-17-222-023-0000 20-17-222-023-0000 20-17-212-014-0000 20-17-121-001-0000 20-17-11-001-0000 20-17-11-001-0000 20-17-11-001-0000 20-17-11-001-0000 20-17-11-001-0000 | 5959 S RACINE AVE 1009 W 59TH ST 1517 W 59TH ST 1517 W 59TH ST 2006 W 68TH PI 5832 S CARPENTER ST 6321 S MARSHFIELD AVE 6816 S MAY ST 5631 S CARPENTER ST 6631 S CARPENTER ST 6631 S CARPENTER ST 66149 S MAY ST 6001 S ASHLAND AVE 1152 W 61ST ST 60018 S ABENDEEN ST 6435 S HOYNE AVE 5121 S JUSTINE ST 5539 S ASHLAND AVE 6508 S DAMEN AVE 5714 S GREEN ST 1036 W 69TH ST 1036 W 69TH ST 1036 W 69TH ST 1036 W 69TH ST 1036 S GREEN ST 1036 W 69TH ST 1036 S SEELEY AVE 6001 S CARPENTER ST | Owned by City | B3-1 RS-3 B3-1 RS-2 RS-3 RS-3 RS-3 RS-3 RS-3 RS-3 RS-3 RS-3 | 16 ENGLEWOOD 16 WEST ENGLEWOOD 16 WEST ENGLEWOOD 16 WEST ENGLEWOOD 16 NEW CITY 16 WEST ENGLEWOOD 16 NEW CITY 16 ENGLEWOOD 16 WEST ENGLEWOOD 16 ENGLEWOOD 16 ENGLEWOOD | Unverified - Partially Verified - Partially Verified - Unverified - Un | |
| 20-17-400-028-0000 20-17-403-005-0000 20-17-403-005-0000 20-17-304-005-0000 20-17-304-005-0000 20-17-304-005-0000 20-17-226-027-0000 20-17-226-027-0000 20-17-211-012-0000 20-17-211-012-0000 20-17-408-0000 20-17-408-0000 20-17-408-0000 20-17-408-0000 20-17-408-0000 20-19-113-013-0000 20-08-301-014-0000 20-19-129-015-0000 20-19-129-015-0000 20-19-129-015-0000 20-19-129-015-0000 20-19-129-015-0000 20-19-129-015-0000 20-19-129-015-0000 20-19-129-015-0000 20-19-129-015-0000 20-17-105-0000 20-17-105-0000 20-17-115-00000 20-17-115-00000 20-17-115-00000 20-17-115-00000 20-17-112-019-0000 20-17-129-010000 20-17-129-0000 | 5959 S RACINE AVE 1009 W 59TH ST 16207 S MARSHFIELD AVE 1345 W 59TH ST 1517 W 59TH ST 1517 W 59TH ST 2006 W 68TH PL 5832 S CARPENTER ST 6321 S MARSHFIELD AVE 6816 S MAY ST 6631 S CARPENTER ST 6431 S CARPENTER ST 6434 S MAY ST 6001 S ASHLAND AVE 1152 W 61ST ST 6018 S ABENDEN ST 6435 S HOYNE AVE 5121 S JUSTINE ST 5392 S ASHLAND AVE 5302 S ASHLAND AVE 5302 S ASHLAND AVE 6608 S DAMEN AVE 5302 S GREEN ST 1036 W 69TH ST 6635 S SEELEY AVE 6601 S CARPENTER ST 6729 S RACINE AVE 5749 S THROOP ST 6632 S JATINE AVE 5749 S THROOP ST | Owned by City | B3-1 RS-3 RS-3 RS-3 RS-3 RS-3 RS-3 RS-3 RS-3 | 16 ENGLEWOOD 16 WEST ENGLEWOOD 16 MEST ENGLEWOOD 16 NEW CITY 16 WEST ENGLEWOOD 16 NEW CITY 16 ENGLEWOOD 16 WEST ENGLEWOOD 16 WEST ENGLEWOOD 16 WEST ENGLEWOOD 16 WEST ENGLEWOOD | Unverified - Partially Verified - Partially Verified - Unverified - Un | |
| 20-17-400-028-0000 20-17-403-005-0000 20-18-431-003-0000 20-17-304-005-0000 20-17-301-004-0000 20-17-301-004-0000 20-17-226-027-0000 20-17-226-027-0000 20-17-211-012-0000 20-17-411-012-0000 20-17-417-022-0000 20-17-408-026-0000 20-17-408-026-0000 20-17-1308-001-0000 20-17-1308-001-0000 20-17-100-011-0000 20-19-113-013-0000 20-08-301-014-0000 20-17-100-011-0000 20-17-122-023-0000 20-07-423-026-0000 20-17-122-019-0000 20-17-122-019-0000 20-17-122-019-0000 20-17-122-019-0000 20-17-122-019-0000 20-17-122-019-0000 20-17-1308-032-0000 20-17-1308-032-0000 20-17-1308-032-0000 | 5959 S RACINE AVE 1009 W 59TH ST 6207 S MARSHFIELD AVE 1345 W 59TH ST 1517 W 59TH ST 1517 W 59TH ST 2006 W 68TH PL 5832 S CARPENTER ST 6321 S MARSHFIELD AVE 6816 S MAY ST 5631 S CARPENTER ST 6149 S MAY ST 6001 S ASHLAND AVE 1152 W 61ST ST 6018 S ABERDEEN ST 6435 S HOYNE AVE 5121 S JUSTINE ST 5393 S ASHLAND AVE 5121 S JUSTINE ST 5302 S ASHLAND AVE 5103 S ASHLAND AVE 5103 S ASHLAND AVE 5103 S ASHLAND AVE 5103 S ASHLAND AVE 5104 S GREEN ST 1036 W 69TH ST 6635 S SEELEY AVE 6601 S CARPENTER ST 6729 S RACINE AVE 5749 S THROOP ST 6032 S JUSTINE ST 6838 S JUSTINE ST | Owned by City | B3-1 RS-3 B3-1 RS-2 RS-3 RS-3 RS-3 RS-3 RS-3 RS-3 RS-3 RS-3 | 16 ENGLEWOOD 16 WEST ENGLEWOOD 16 NEW CITY 16 WEST ENGLEWOOD 16 NEW CITY 16 ENGLEWOOD 16 NEW CITY 16 ENGLEWOOD 16 WEST ENGLEWOOD 16 ENGLEWOOD 16 WEST ENGLEWOOD 16 ENGLEWOOD 16 WEST ENGLEWOOD 16 WEST ENGLEWOOD 16 WEST ENGLEWOOD 16 ENGLEWOOD 16 WEST ENGLEWOOD | Unverified - Partially Verified - Partially Verified - Unverified - Un | |
| 20-17-400-028-0000 20-17-403-005-0000 20-18-431-003-0000 20-17-304-005-0000 20-17-301-004-0000 20-17-301-004-0000 20-17-226-027-0000 20-19-207-004-0000 20-17-226-027-0000 20-17-417-022-0000 20-17-417-022-0000 20-17-408-001-0000 20-17-408-01-0000 20-17-408-01-0000 20-17-408-01-0000 20-17-100-011-0000 20-17-100-011-0000 20-17-222-023-0000 20-07-423-026-0000 20-17-222-023-0000 20-17-100-011-0000 20-17-100-011-0000 20-17-100-010-0000 20-17-100-010-0000 20-17-100-010-0000 20-17-100-010-0000 20-17-100-010-0000 20-17-100-010-0000 20-17-100-010-0000 20-17-122-019-0000 20-17-122-019-0000 20-17-122-019-0000 20-17-122-038-030-00000 20-17-122-038-030-00000 20-17-122-6031-0000 | 5959 S RACINE AVE 1009 W 59TH ST 6207 S MARSHFIELD AVE 1345 W 59TH ST 1517 W 59TH ST 1517 W 59TH ST 15206 W 68TH PL 5832 S CARPENTER ST 6321 S MARSHFIELD AVE 6816 S MAY ST 5631 S CARPENTER ST 6149 S MAY ST 6001 S ASHLAND AVE 1152 W 61ST ST 6018 S ABERDEEN ST 6435 S HOYNE AVE 5121 S JUSTINE ST 5539 S ASHLAND AVE 5302 S ASHLAND AVE 5302 S ASHLAND AVE 6088 S DAMEN AVE 5302 S ASHLAND AVE 6088 S DAMEN AVE 5714 S GREEN ST 1036 W 69TH ST 6635 S SEELEY AVE 6001 S CARPENTER ST 6729 S RACINE AVE 5749 S THROOP ST 6032 S JUSTINE ST 6838 S JUSTINE ST 5838 S JUSTINE ST 5838 S JUSTINE ST | Owned by City | B3-1 RS-3 B3-1 RS-2 RS-3 RS-3 RS-3 RS-3 RS-3 RS-3 RS-3 RS-3 | 16 ENGLEWOOD 16 WEST ENGLEWOOD 16 WEST ENGLEWOOD 16 WEST ENGLEWOOD 16 ENGLEWOOD 16 WEST ENGLEWOOD 16 WEST ENGLEWOOD 16 NEW CITY 16 WEST ENGLEWOOD 16 NEW CITY 16 ENGLEWOOD 16 WEST ENGLEWOOD 16 ENGLEWOOD | Unverified - Partially Verified - Partially Verified - Unverified - Un | |
| 20-17-400-028-0000 20-17-403-005-0000 20-17-403-005-0000 20-17-304-005-0000 20-17-304-005-0000 20-17-304-005-0000 20-17-226-027-0000 20-17-226-027-0000 20-17-211-012-0000 20-17-211-012-0000 20-17-408-0000 20-17-408-0000 20-17-408-0000 20-17-408-0000 20-17-408-0000 20-17-408-0000 20-19-113-013-0000 20-08-301-014-0000 20-19-129-015-0000 20-17-109-0000 20-17-109-0000 20-17-109-0000 20-17-109-0000 20-17-109-0000 20-17-109-0000 20-17-109-0000 20-17-109-0000 20-17-109-0000 20-17-109-0000 20-17-122-013-0000 20-17-122-013-0000 20-17-122-013-0000 20-17-122-013-0000 20-17-122-013-0000 20-17-122-013-0000 20-17-122-013-0000 20-17-122-013-0000 20-17-122-013-0000 20-17-122-013-0000 20-17-122-013-0000 20-17-122-013-0000 20-17-225-027-0000 | 5959 S RACINE AVE 1009 W 59TH ST 1517 W 59TH ST 1517 W 59TH ST 2006 W 68TH PI 5832 S CARPENTER ST 6321 S MARSHFIELD AVE 6816 S MAY ST 6321 S MARSHFIELD AVE 6816 S MAY ST 6001 S ASHLAND AVE 1152 W 61ST ST 6001 S ASHLAND AVE 1152 W 61ST ST 6018 S ABENDEN ST 6435 S HOYNE AVE 5121 S JUSTINE ST 5392 S ASHLAND AVE 5121 S JUSTINE ST 5302 S ASHLAND AVE 6608 S DAMEN AVE 5302 S ASHLAND AVE 5302 S ASHLAND AVE 5302 S ASHLAND AVE 5714 S GREEN ST 1036 W 69TH ST 6635 S SEELEY AVE 6001 S CARPENTER ST 6729 S RACINE AVE 5749 S THROOP ST 6632 S JUSTINE ST 6838 S JUSTINE ST | Owned by City | B3-1 RS-3 B3-1 RS-2 RS-3 RS-3 RS-3 RS-3 RS-3 RS-3 RS-3 RS-3 | 16 ENGLEWOOD 16 WEST ENGLEWOOD 16 NEW CITY 16 WEST ENGLEWOOD 16 NEW CITY 16 ENGLEWOOD 16 NEW CITY 16 ENGLEWOOD 16 WEST ENGLEWOOD 16 ENGLEWOOD 16 WEST ENGLEWOOD 16 ENGLEWOOD 16 WEST ENGLEWOOD 16 WEST ENGLEWOOD 16 WEST ENGLEWOOD 16 ENGLEWOOD 16 WEST ENGLEWOOD | Unverified - Partially Verified - Partially Verified - Unverified - Partially Verified | |
| 20-17-400-028-0000 20-17-403-005-0000 20-18-431-003-0000 20-17-304-005-0000 20-17-301-004-0000 20-17-301-004-0000 20-17-226-027-0000 20-19-207-004-0000 20-17-226-027-0000 20-17-417-022-0000 20-17-417-022-0000 20-17-408-001-0000 20-17-408-01-0000 20-17-408-01-0000 20-17-408-01-0000 20-17-100-011-0000 20-17-100-011-0000 20-17-222-023-0000 20-07-423-026-0000 20-17-222-023-0000 20-17-100-011-0000 20-17-100-011-0000 20-17-100-010-0000 20-17-100-010-0000 20-17-100-010-0000 20-17-100-010-0000 20-17-100-010-0000 20-17-100-010-0000 20-17-100-010-0000 20-17-122-019-0000 20-17-122-019-0000 20-17-122-019-0000 20-17-122-038-030-00000 20-17-122-038-030-00000 20-17-122-6031-0000 | 5959 S RACINE AVE 1009 W 59TH ST 6207 S MARSHFIELD AVE 1345 W 59TH ST 1517 W 59TH ST 1517 W 59TH ST 15206 W 68TH PL 5832 S CARPENTER ST 6321 S MARSHFIELD AVE 6816 S MAY ST 5631 S CARPENTER ST 6149 S MAY ST 6001 S ASHLAND AVE 1152 W 61ST ST 6018 S ABERDEEN ST 6435 S HOYNE AVE 5121 S JUSTINE ST 5539 S ASHLAND AVE 5302 S ASHLAND AVE 5302 S ASHLAND AVE 6088 S DAMEN AVE 5302 S ASHLAND AVE 6088 S DAMEN AVE 5714 S GREEN ST 1036 W 69TH ST 6635 S SEELEY AVE 6001 S CARPENTER ST 6729 S RACINE AVE 5749 S THROOP ST 6032 S JUSTINE ST 6838 S JUSTINE ST 5838 S JUSTINE ST 5838 S JUSTINE ST | Owned by City | B3-1 RS-3 RS-3 RS-3 RS-3 RS-3 RS-3 RS-3 RS-3 | 16 ENGLEWOOD 16 WEST ENGLEWOOD 16 WEST ENGLEWOOD 16 WEST ENGLEWOOD 16 WEST ENGLEWOOD 16 WEST ENGLEWOOD 16 WEST ENGLEWOOD 16 ENGLEWOOD 16 WEST ENGLEWOOD 16 ENGLEWOOD 16 WEST ENGLEWOOD 16 ENGLEWOOD | Unverified - Partially Verified - Partially Verified - Unverified - Un | |
| 20-17-400-028-0000 20-17-403-005-0000 20-18-431-003-0000 20-17-304-005-0000 20-17-304-005-0000 20-17-301-004-0000 20-17-216-027-0000 20-17-226-027-0000 20-17-211-012-0000 20-17-411-012-0000 20-17-417-022-0000 20-17-408-026-0000 20-17-408-026-0000 20-17-409-026-0000 20-17-409-026-0000 20-17-100-011-0000 20-19-113-013-0000 20-08-301-014-0000 20-17-100-011-0000 20-17-122-012-0000 20-17-122-012-0000 20-17-122-012-0000 20-17-122-012-0000 20-17-122-012-0000 20-17-122-012-0000 20-17-122-013-0000 20-17-122-013-0000 20-17-122-013-0000 20-17-226-031-0000 20-17-225-027-0000 20-17-225-027-0000 20-17-225-027-0000 20-17-225-027-0000 20-17-225-027-0000 20-17-225-027-0000 20-17-225-027-0000 20-17-225-027-0000 | 5959 S RACINE AVE 1009 W 59TH ST 6207 S MARSHFIELD AVE 1345 W 59TH ST 1517 W 59TH ST 1517 W 59TH ST 2006 W 68TH PL 5832 S CARPENTER ST 6321 S MARSHFIELD AVE 6816 S MAY ST 5631 S CARPENTER ST 6149 S MAY ST 6618 S CARPENTER ST 6149 S MAY ST 6018 S ABENDEEN ST 6435 S HOYNE AVE 5121 S JUSTINE ST 5539 S ASHLAND AVE 5121 S JUSTINE ST 5392 S ASHLAND AVE 6302 S ASHLAND AVE 6302 S ASHLAND AVE 5302 S ASHLAND AVE 5302 S ASHLAND AVE 5749 S THROOP ST 6635 S SEELEY AVE 6001 S CARPENTER ST 6729 S RACINE AVE 5749 S THROOP ST 6032 S JUSTINE ST 5842 S CARPENTER ST 1110 W 59TH ST 5842 S CARPENTER ST 1110 W 59TH ST 5534 S ABERDEEN ST | Owned by City | B3-1 RS-3 B3-1 RS-3 RS-3 RS-3 RS-3 RS-3 RS-3 RS-3 RS-3 | 16 ENGLEWOOD 16 WEST ENGLEWOOD 16 MEST ENGLEWOOD 16 NEW CITY 16 WEST ENGLEWOOD 16 NEW CITY 16 ENGLEWOOD 16 MEST ENGLEWOOD 16 WEST ENGLEWOOD 16 ENGLEWOOD | Unverified - Partially Verified - Partially Verified - Unverified - Partially Verified | |
| 20-17-400-028-0000 20-17-403-005-0000 20-18-431-003-0000 20-17-304-005-0000 20-17-304-005-0000 20-17-301-004-0000 20-17-301-004-0000 20-17-226-027-0000 20-17-226-027-0000 20-17-211-012-0000 20-17-417-022-0000 20-17-417-022-0000 20-17-408-026-0000 20-17-408-026-0000 20-17-409-026-0000 20-17-100-011-0000 20-19-113-013-0000 20-08-301-014-0000 20-17-100-011-0000 20-17-122-012-0000 20-17-122-012-0000 20-17-122-010-0000 20-17-122-010-0000 20-17-122-010-0000 20-17-122-010-0000 20-17-122-010-0000 20-17-122-010-0000 20-17-122-010-0000 20-17-122-010-0000 20-17-122-010-0000 20-17-210-028-0000 20-17-114-002-0000 20-17-114-002-0000 20-17-114-002-0000 20-17-114-00000 20-17-114-00000 20-17-114-00000 20-17-114-00000 20-17-114-00000 20-17-114-00000 20-17-114-00000 20-17-114-00000 20-17-114-00000 20-17-114-00000 20-17-114-000000 20-17-114-000000 20-17-114-000000 20-17-114-0000000 20-17-114-0000000000000000000000000000000 | 5959 S RACINE AVE 1009 W 59TH ST 6207 S MARSHFIELD AVE 1345 W 59TH ST 1517 W 59TH ST 1517 W 59TH ST 2006 W 68TH PL 5832 S CARPENTER ST 6321 S MARSHFIELD AVE 6816 S MAY ST 5631 S CARPENTER ST 6149 S MAY ST 5631 S CARPENTER ST 6149 S MAY ST 6001 S ASHLAND AVE 1152 W 61ST ST 6018 S ABERDEEN ST 6435 S HOYNE AVE 5121 S JUSTINE ST 5539 S ASHLAND AVE 5121 S JUSTINE ST 5539 S ASHLAND AVE 6008 S DAMEN AVE 5302 S ASHLAND AVE 6008 S DAMEN AVE 5302 S ASHLAND AVE 5749 S THROOP ST 6633 S SEELEY AVE 6001 S CARPENTER ST 6729 S RACINE AVE 5749 S THROOP ST 6838 S JUSTINE ST 5842 S CARPENTER ST 1100 W 59TH ST 5842 S CARPENTER ST 1110 W 59TH ST 5633 S THROOP ST | Owned by City | B3-1 RS-3 B3-1 RS-3 RS-3 RS-3 RS-3 RS-3 RS-3 RS-3 RS-3 | 16 ENGLEWOOD 16 WEST ENGLEWOOD 16 WEST ENGLEWOOD 16 MEST ENGLEWOOD 16 MEST ENGLEWOOD 16 WEST ENGLEWOOD 16 WEST ENGLEWOOD 16 WEST ENGLEWOOD 16 WEST ENGLEWOOD 16 WEST ENGLEWOOD 16 ENGLEWOOD 16 WEST ENGLEWOOD | Unverified - Partially Verified - Partially Verified - Unverified - Partially Verified - P | |
| 20-17-400-028-0000 20-17-403-005-0000 20-17-304-005-0000 20-17-301-004-0000 20-17-301-004-0000 20-17-301-004-0000 20-19-301-6042-0000 20-19-307-004-0000 20-19-207-004-0000 20-19-207-004-0000 20-17-211-012-0000 20-17-410-702-0000 20-17-408-0000 20-19-13-0000 20-19-13-010-0000 20-19-13-010-0000 20-19-19-0000 20-19-19-0000 20-19-19-0000 20-19-19-0000 20-19-19-0000 20-19-19-0000 20-17-212-010-0000 20-17-212-010-0000 20-17-212-010-0000 20-17-212-010-0000 20-17-212-010-0000 20-17-212-010-0000 20-17-212-010-0000 20-17-212-010-0000 20-17-212-010-0000 20-17-212-010-0000 20-17-213-0000 20-17-214-0000 20-17-214-0000 20-17-304-004-0000 20-17-304-004-0000 20-17-304-004-0000 20-17-304-004-0000 20-17-304-004-0000 20-17-304-004-0000 20-17-304-004-0000 20-17-304-004-0000 20-17-304-004-0000 20-17-304-004-0000 20-17-304-004-0000 | 5959 S RACINE AVE 1009 W 59TH ST 1517 W 59TH ST 1517 W 59TH ST 2006 W 68TH PL 5832 S CARPENTER ST 6321 S MARSHFIELD AVE 6816 S MAY ST 5631 S CARPENTER ST 6315 S MARSHFIELD AVE 6816 S MAY ST 6001 S ASHLAND AVE 1152 W 61ST ST 6001 S ASHLAND AVE 1152 W 61ST ST 6001 S ASHLAND AVE 1152 W 61ST ST 6031 S ABRODEN ST 6435 S HOYNE AVE 5121 S JUSTINE ST 5539 S ASHLAND AVE 5121 S JUSTINE ST 5302 S ASHLAND AVE 6608 S DAMEN AVE 5714 S GREEN ST 1036 W 69TH ST 6635 S SELELY AVE 6001 S CARPENTER ST 6729 S RACINE AVE 5749 S THROOP ST 6838 S JUSTINE ST 5842 S CARPENTER ST 1110 W 59TH ST 5534 S ABERDEEN ST 5534 S ABERDEEN ST 5535 S THROOP ST 1349 W 59TH ST 1349 W 59TH ST 15400 W 59TH ST 15400 W 59TH ST 15400 S MAY ST 15909 W 51ST ST | Owned by City | B3-1 RS-3 B3-1 RS-2 RS-3 RS-3 RS-3 RS-3 RS-3 RS-3 RS-3 RS-3 | 16 ENGLEWOOD 16 WEST ENGLEWOOD 16 WEST ENGLEWOOD 16 WEST ENGLEWOOD 16 WEST ENGLEWOOD 16 WEST ENGLEWOOD 16 NEW CITY 16 WEST ENGLEWOOD 16 WEST ENGLEWOOD 16 WEST ENGLEWOOD 16 WEST ENGLEWOOD 16 ENGLEWOOD 16 WEST ENGLEWOOD 16 ENGLEWOOD 16 ENGLEWOOD 16 ENGLEWOOD 16 ENGLEWOOD 16 ENGLEWOOD | Unverified - Partially Verified - Partially Verified - Unverified - Un | |
| 20-17-400-028-0000 20-17-403-005-0000 20-17-304-005-0000 20-17-304-005-0000 20-17-304-005-0000 20-17-304-005-0000 20-17-206-027-0000 20-17-226-027-0000 20-17-211-012-0000 20-17-211-012-0000 20-17-408-026-0000 20-17-408-026-0000 20-17-408-026-0000 20-17-408-026-0000 20-17-408-026-0000 20-17-408-026-0000 20-19-113-013-0000 20-19-129-025-0000 20-17-109-0000 20-17-109-0000 20-17-109-0000 20-17-109-0000 20-17-109-0000 20-17-122-013-0000 20-17-122-013-0000 20-17-122-013-0000 20-17-122-013-0000 20-17-122-013-0000 20-17-122-013-0000 20-17-123-010-0000 20-17-124-010-0000 20-17-125-027-0000 20-17-140-0000 20-17-140-0000 20-17-140-0000 20-17-140-0000 20-17-140-0000 20-17-140-0000 20-17-140-0000 20-17-140-0000 20-17-140-0000 20-17-140-0000 20-17-140-0000 20-17-140-00000 20-17-140-00000 20-17-140-00000 20-17-140-00000 20-10-00000000000000000000000000 | 5959 S RACINE AVE 1009 W 59TH ST 1517 W 59TH ST 1517 W 59TH ST 2006 W 68TH PI 5832 S CARPENTER ST 6321 S MARSHFIELD AVE 6816 S MAY ST 5631 S CARPENTER ST 6321 S MARSHFIELD AVE 6816 S MAY ST 5631 S CARPENTER ST 6149 S MAY ST 6001 S ASHLAND AVE 1152 W 61ST ST 6018 S ABERDEEN ST 6435 S HOYNE AVE 5121 S JUSTINE ST 5392 S ASHLAND AVE 5121 S JUSTINE ST 5392 S ASHLAND AVE 5302 S ASHLAND AVE 6608 S DAMEN AVE 5302 S ASHLAND AVE 5303 S SEELEY AVE 6603 S CARPENTER ST 6729 S RACINE AVE 5749 S THROOP ST 6838 S JUSTINE ST 6838 S JUSTINE ST 5842 S CARPENTER ST 1110 W 59TH ST 5534 S ABERDEEN ST 5533 S THROOP ST 1349 W 59TH ST 6240 S MAY ST 1509 W 51ST ST 1535 W 63RD ST | Owned by City | B3-1 RS-3 B3-1 RS-2 RS-3 RS-3 RS-3 RS-3 RS-3 RS-3 RS-3 RS-3 | 16 ENGLEWOOD 16 WEST ENGLEWOOD 16 WEST ENGLEWOOD 16 NEW CITY 16 WEST ENGLEWOOD 16 NEW CITY 16 ENGLEWOOD 16 NEW CITY 16 ENGLEWOOD 16 WEST ENGLEWOOD 16 WEST ENGLEWOOD 16 WEST ENGLEWOOD 16 WEST ENGLEWOOD 16 WEST ENGLEWOOD 16 WEST ENGLEWOOD 16 ENGLEWOOD | Unverified - Partially Verified - | |
| 20-17-400-028-0000 20-17-403-005-0000 20-18-431-003-0000 20-17-304-005-0000 20-17-304-005-0000 20-17-301-004-0000 20-17-216-027-0000 20-17-226-027-0000 20-17-211-012-0000 20-17-211-012-0000 20-17-417-022-0000 20-17-408-026-0000 20-17-408-026-0000 20-17-409-026-0000 20-17-409-026-0000 20-17-100-011-0000 20-17-100-011-0000 20-17-100-011-0000 20-17-121-010-0000 20-17-121-010-0000 20-17-121-010-0000 20-17-121-010-0000 20-17-121-010-0000 20-17-121-010-0000 20-17-121-010-0000 20-17-121-010-0000 20-17-121-010-0000 20-17-121-010-0000 20-17-121-010-0000 20-17-121-010-0000 20-17-121-010-0000 20-17-121-010-0000 20-17-121-010-0000 20-17-121-010-0000 20-17-121-010-0000 20-17-121-010-0000 20-17-121-010-0000 20-17-114-012-0000 20-17-114-012-0000 20-17-114-012-0000 20-17-114-010-0000 20-17-114-010-0000 20-17-114-010-0000 20-17-114-010-0000 20-17-114-010-0000 20-17-114-010-0000 20-18-416-026-0000 | 5959 S RACINE AVE 1009 W 59TH ST 6207 S MARSHFIELD AVE 1345 W 59TH ST 1517 W 59TH ST 1517 W 59TH ST 2006 W 68TH PL 5832 S CARPENTER ST 6321 S MARSHFIELD AVE 6816 S MAY ST 5631 S CARPENTER ST 6149 S MAY ST 6018 S AGHENTER ST 6149 S MAY ST 6018 S ABERDEEN ST 6435 S HOYNE AVE 5121 S JUSTINE ST 5539 S ASHLAND AVE 5121 S JUSTINE ST 5539 S ASHLAND AVE 6008 S DAMEN AVE 5302 S ASHLAND AVE 6008 S DAMEN AVE 5302 S ASHLAND AVE 5302 S ASHLAND AVE 5749 S THROOP ST 6035 S SEELEY AVE 6001 S CARPENTER ST 6729 S RACINE AVE 5749 S THROOP ST 6838 S JUSTINE ST 5842 S CARPENTER ST 1100 W 59TH ST 5534 S ABERDEEN ST 5533 S ABREDEEN ST 5633 S THROOP ST 1100 W 59TH ST 5534 S ABERDEEN ST 5633 S THROOP ST 1509 W 51ST ST 1509 W 51ST ST 1509 W 51ST ST 1538 W 63RD ST 6108 S WINCHESTER AVE | Owned by City | B3-1 RS-3 B3-1 RS-3 RS-3 RS-3 RS-3 RS-3 RS-3 RS-3 RS-3 | 16 ENGLEWOOD 16 WEST ENGLEWOOD 16 WEST ENGLEWOOD 16 MEST ENGLEWOOD 16 MEST ENGLEWOOD 16 MEST ENGLEWOOD 16 WEST ENGLEWOOD 16 WEST ENGLEWOOD 16 ENGLEWOOD 16 ENGLEWOOD 16 ENGLEWOOD 16 ENGLEWOOD 16 ENGLEWOOD 16 WEST ENGLEWOOD 16 WEST ENGLEWOOD 16 WEST ENGLEWOOD 16 MEST ENGLEWOOD 16 ENGLEWOOD | Unverified - Partially Verified - | |
| 20-17-400-028-0000 20-17-403-005-0000 20-17-304-005-0000 20-17-304-005-0000 20-17-301-004-0000 20-17-301-004-0000 20-17-226-027-0000 20-17-226-027-0000 20-17-211-012-0000 20-17-211-012-0000 20-17-408-0000 20-17-408-0000 20-17-408-0000 20-17-408-0000 20-19-113-013-0000 20-19-113-013-0000 20-19-113-013-0000 20-19-113-013-0000 20-19-113-013-0000 20-19-113-013-0000 20-17-212-013-0000 20-17-212-013-0000 20-17-129-010-0000 20-17-129-010-0000 20-17-129-010-0000 20-17-111-0010-0000 20-17-111-0010-0000 20-17-111-0010-0000 20-17-111-0010-0000 20-17-111-0010-0000 20-17-111-0010-0000 20-17-111-0010-0000 20-17-111-0010-0000 20-17-111-0010-0000 20-17-111-0010-0000 20-17-111-0010-0000 20-17-111-0010-0000 20-17-111-0010-0000 20-17-111-0010-0000 20-17-111-0010-0000 20-17-111-0010-0000 20-17-111-0010-0000 20-17-114-002-0000 20-17-1424-030-0000 20-17-1424-030-0000 20-18-416-026-0000 20-18-416-026-00000 20-10-046-016-0000 | 5995 RACINE AVE 1009 W 59TH ST 1517 W 59TH ST 1518 ST 1518 ST 1519 S | Owned by City | B3-1 RS-3 B3-1 RS-2 RS-3 RS-3 RS-3 RS-3 RS-3 RS-3 RS-3 RS-3 | 16 ENGLEWOOD 16 WEST ENGLEWOOD 16 WEST ENGLEWOOD 16 WEST ENGLEWOOD 16 WEST ENGLEWOOD 16 WEST ENGLEWOOD 16 NEW CITY 16 WEST ENGLEWOOD 16 WEST ENGLEWOOD 16 WEST ENGLEWOOD 16 NEW CITY 16 WEST ENGLEWOOD 16 NEW CITY | Unverified - Partially Verified - Partially Verified - Unverified - Un | |
| 20-17-400-028-0000 20-17-403-005-0000 20-18-431-003-0000 20-17-304-005-0000 20-17-304-005-0000 20-17-301-004-0000 20-17-216-027-0000 20-17-226-027-0000 20-17-211-012-0000 20-17-211-012-0000 20-17-417-022-0000 20-17-408-026-0000 20-17-408-026-0000 20-17-409-026-0000 20-17-409-026-0000 20-17-100-011-0000 20-17-100-011-0000 20-17-100-011-0000 20-17-121-010-0000 20-17-121-010-0000 20-17-121-010-0000 20-17-121-010-0000 20-17-121-010-0000 20-17-121-010-0000 20-17-121-010-0000 20-17-121-010-0000 20-17-121-010-0000 20-17-121-010-0000 20-17-121-010-0000 20-17-121-010-0000 20-17-121-010-0000 20-17-121-010-0000 20-17-121-010-0000 20-17-121-010-0000 20-17-121-010-0000 20-17-121-010-0000 20-17-121-010-0000 20-17-114-012-0000 20-17-114-012-0000 20-17-114-012-0000 20-17-114-010-0000 20-17-114-010-0000 20-17-114-010-0000 20-17-114-010-0000 20-17-114-010-0000 20-17-114-010-0000 20-18-416-026-0000 | 5959 S RACINE AVE 1009 W 59TH ST 6207 S MARSHFIELD AVE 1345 W 59TH ST 1517 W 59TH ST 1517 W 59TH ST 2006 W 68TH PL 5832 S CARPENTER ST 6321 S MARSHFIELD AVE 6816 S MAY ST 5631 S CARPENTER ST 6149 S MAY ST 6018 S AGHENTER ST 6149 S MAY ST 6018 S ABERDEEN ST 6435 S HOYNE AVE 5121 S JUSTINE ST 5539 S ASHLAND AVE 5121 S JUSTINE ST 5539 S ASHLAND AVE 6008 S DAMEN AVE 5302 S ASHLAND AVE 6008 S DAMEN AVE 5302 S ASHLAND AVE 5302 S ASHLAND AVE 5749 S THROOP ST 6035 S SEELEY AVE 6001 S CARPENTER ST 6729 S RACINE AVE 5749 S THROOP ST 6838 S JUSTINE ST 5842 S CARPENTER ST 1100 W 59TH ST 5534 S ABERDEEN ST 5533 S ABREDEEN ST 5633 S THROOP ST 1100 W 59TH ST 5534 S ABERDEEN ST 5633 S THROOP ST 1509 W 51ST ST 1509 W 51ST ST 1509 W 51ST ST 1538 W 63RD ST 6108 S WINCHESTER AVE | Owned by City | B3-1 RS-3 B3-1 RS-3 RS-3 RS-3 RS-3 RS-3 RS-3 RS-3 RS-3 | 16 ENGLEWOOD 16 WEST ENGLEWOOD 16 WEST ENGLEWOOD 16 MEST ENGLEWOOD 16 MEST ENGLEWOOD 16 MEST ENGLEWOOD 16 WEST ENGLEWOOD 16 WEST ENGLEWOOD 16 ENGLEWOOD 16 ENGLEWOOD 16 ENGLEWOOD 16 ENGLEWOOD 16 ENGLEWOOD 16 WEST ENGLEWOOD 16 WEST ENGLEWOOD 16 WEST ENGLEWOOD 16 MEST ENGLEWOOD 16 ENGLEWOOD | Unverified - Partially Verified - | |
| 20-17-400-028-0000 20-17-403-005-0000 20-17-304-005-0000 20-17-304-005-0000 20-17-304-005-0000 20-17-304-005-0000 20-17-206-027-0000 20-17-226-027-0000 20-17-211-012-0000 20-17-417-022-0000 20-17-418-040-0000 20-17-418-040-0000 20-17-408-026-0000 20-17-13-013-0000 20-18-13-013-0000 20-19-113-013-0000 20-19-113-013-0000 20-19-113-013-0000 20-19-113-013-0000 20-17-100-011-00000 20-19-129-025-0000 20-17-100-011-00000 20-17-100-011-00000 20-17-127-013-010000 20-17-127-013-010000 20-17-127-013-010000 20-17-127-013-010000 20-17-127-013-010000 20-17-13-010-0000 20-17-13-010-0000 20-17-13-010-0000 20-17-13-010-0000 20-17-1424-030-00000 20-17-424-030-00000 20-00-00000 20-00000000000000 | 5959 S RACINE AVE 1009 W 59TH ST 1517 W 59TH ST 1517 W 59TH ST 2006 W 68TH PL 5832 S CARPENTER ST 6321 S MARSHFIELD AVE 6816 S MAY ST 5631 S CARPENTER ST 6321 S MARSHFIELD AVE 6816 S MAY ST 5631 S CARPENTER ST 6149 S MAY ST 6001 S ASHLAND AVE 1152 W 61ST ST 6001 S ASHLAND AVE 1152 W 61ST ST 6018 S ABERDEEN ST 6435 S HOYNE AVE 5121 S JUSTINE ST 5392 S ASHLAND AVE 5302 S ASHLAND AVE 5121 S JUSTINE ST 5393 S ASHLAND AVE 5302 S ASHLAND AVE 5303 S JUSTINE ST 6635 S SEELEY AVE 6001 S CARPENTER ST 6729 S RACINE AVE 5749 S THROOP ST 6032 S JUSTINE ST 5842 S CARPENTER ST 1101 W 59TH ST 5534 S ABERDEEN ST 5534 S ABERDEEN ST 5535 ST STROOP ST 11034 W 59TH ST 15240 S MAY ST 1509 W 51ST ST 1538 W 63RD ST 6188 S WINCHESTER AVE 5139 S PAULINA ST | Owned by City | B3-1 RS-3 B3-1 RS-3 RS-3 RS-3 RS-3 RS-3 RS-3 RS-3 RS-3 | 16 ENGLEWOOD 16 WEST ENGLEWOOD 16 WEST ENGLEWOOD 16 NEW CITY 16 WEST ENGLEWOOD 16 NEW CITY 16 ENGLEWOOD 16 WEST ENGLEWOOD 16 WEST ENGLEWOOD 16 WEST ENGLEWOOD 16 WEST ENGLEWOOD 16 ENGLEWOOD 16 WEST ENGLEWOOD 16 NEW CITY 16 WEST ENGLEWOOD 16 NEW CITY 16 WEST ENGLEWOOD | Unverified - Partially Verified - Unverified - Partially Verified - Unverified | |
| 20-17-400-028-0000 20-17-403-005-0000 20-18-431-003-0000 20-17-304-005-0000 20-17-304-005-0000 20-17-301-004-0000 20-17-301-004-0000 20-17-226-027-0000 20-17-226-027-0000 20-17-211-012-0000 20-17-417-022-0000 20-17-417-022-0000 20-17-408-026-0000 20-17-408-026-0000 20-17-409-026-0000 20-17-409-026-0000 20-17-100-011-0000 20-19-113-013-0000 20-19-113-013-0000 20-17-122-023-0000 20-17-122-023-0000 20-17-122-010-0000 20-17-122-010-0000 20-17-122-010-0000 20-17-122-010-0000 20-17-122-010-0000 20-17-122-010-0000 20-17-122-010-0000 20-17-124-010-0000 20-17-124-010-0000 20-17-100-010-0000 20-17-100-010-0000 20-17-100-010-0000 20-17-100-010-0000 20-17-100-010-0000 20-17-100-010-0000 20-17-100-0000 20-17-100-0000 20-17-100-0000 20-17-100-0000 20-17-100-0000 20-17-100-00000 20-17-100-00000 20-17-100-00000 20-17-100-000000 20-17-100-000000 20-17-332-00000 20-17-332-000000 20-17-332-0000000 20-17-332-029-0000 | 5959 S RACINE AVE 1009 W 59TH ST 6207 S MARSHFIELD AVE 1345 W 59TH ST 1517 W 59TH ST 1517 W 59TH ST 2006 W 68TH PL 5832 S CARPENTER ST 6321 S MARSHFIELD AVE 6816 S MAY ST 5631 S CARPENTER ST 6321 S MARSHFIELD AVE 6816 S MAY ST 5631 S CARPENTER ST 6149 S MAY ST 6001 S ASHLAND AVE 1152 W 61ST ST 6018 S ABERDEEN ST 6435 S HOYNE AVE 5121 S JUSTINE ST 5539 S ASHLAND AVE 5121 S JUSTINE ST 5539 S ASHLAND AVE 6608 S DAMEN AVE 5302 S ASHLAND AVE 6608 S DAMEN AVE 5302 S ASHLAND AVE 5749 S THROOP ST 6633 S SEELEY AVE 6001 S CARPENTER ST 6729 S RACINE AVE 5749 S THROOP ST 6838 S JUSTINE ST 5842 S CARPENTER ST 1110 W 59TH ST 5633 S THROOP ST 1100 S 571 S THROOP ST 1103 W 59TH ST 1563 S A SHERDEEN ST 1563 S THROOP ST 1563 S S ST ST 1563 S S SPAULINA ST 1585 W 63RD ST 6108 S WINCHESTER AVE 5139 S PAULINA ST 1548 W 69TH ST 1548 W 69TH ST 1548 W 69TH ST | Owned by City | B3-1 RS-3 RS-3 RS-3 RS-3 RS-3 RS-3 RS-3 RS-3 | 16 ENGLEWOOD 16 WEST ENGLEWOOD 16 WEST ENGLEWOOD 16 NEW CITY 16 WEST ENGLEWOOD 16 NEW CITY 16 ENGLEWOOD 16 WEST ENGLEWOOD 16 WEST ENGLEWOOD 16 WEST ENGLEWOOD 16 WEST ENGLEWOOD 16 NEW CITY 16 WEST ENGLEWOOD 16 NEW CITY 16 WEST ENGLEWOOD 16 NEW CITY 16 WEST ENGLEWOOD | Unverified - Partially Verified - Unverified | |
| 20-17-400-028-0000 20-17-403-005-0000 20-18-431-003-0000 20-17-304-005-0000 20-17-304-005-0000 20-17-301-004-0000 20-17-301-004-0000 20-17-226-027-0000 20-17-226-027-0000 20-17-211-012-0000 20-17-417-022-0000 20-17-417-022-0000 20-17-408-026-0000 20-17-409-026-0000 20-17-409-026-0000 20-17-100-011-0000 20-17-100-011-0000 20-17-100-011-0000 20-17-121-010-0000 20-17-121-010-0000 20-17-121-010-0000 20-17-121-010-0000 20-17-121-010-0000 20-17-121-010-0000 20-17-121-010-0000 20-17-121-010-0000 20-17-121-010-0000 20-17-121-010-0000 20-17-121-010-0000 20-17-121-010-0000 20-17-121-010-0000 20-17-121-010-0000 20-17-121-010-0000 20-17-121-010-0000 20-17-121-010-0000 20-17-114-010-0000 20-17-114-010-0000 20-17-114-010-0000 20-17-114-010-0000 20-17-114-010-0000 20-17-114-010-0000 20-17-114-010-0000 20-17-114-010-0000 20-17-114-010-0000 20-17-114-010-0000 20-17-114-010-0000 20-17-114-010-0000 20-17-114-010-0000 20-17-114-010-0000 20-17-114-010-0000 20-17-116-010-0000 20-17-116-010-0000 20-17-116-000000 20-17-116-00000000 20-17-116-00000000 20-20-016-0000 | 5959 S RACINE AVE 1009 W 59TH ST 6207 S MARSHFIELD AVE 1345 W 59TH ST 1517 W 59TH ST 1517 W 59TH ST 1517 W 59TH ST 1517 W 59TH ST 16321 S MARSHFIELD AVE 6816 S MAY ST 6321 S MARSHFIELD AVE 6816 S MAY ST 6631 S CARPENTER ST 6149 S MAY ST 6618 S CARPENTER ST 6149 S MAY ST 6018 S ABERDEEN ST 6435 S HOYNE AVE 5121 S JUSTINE ST 5539 S ASHLAND AVE 5121 S JUSTINE ST 5539 S ASHLAND AVE 6608 S DAMEN AVE 5302 S ASHLAND AVE 6714 S GREEN ST 1036 W 69TH ST 1036 W 69TH ST 6635 S SEELEY AVE 6001 S CARPENTER ST 1072 S RACINE AVE 5749 S THROOP ST 6638 S JUSTINE ST 5842 S CARPENTER ST 1110 W 59TH ST 5633 S HOROD ST 1110 W 59TH ST 5633 S THROOP ST 1509 W 51ST ST 1509 W 51ST ST 1509 W 51ST ST 1509 W 51ST ST 1535 W 63RD ST 15135 W 63RD ST 15135 W 63RD ST 51153 S PAULINA ST 1548 W 69TH ST 1522 W 63RD ST 5711 S ASHLAND AVE 6830 S CARPENTER ST | Owned by City Ow | B3-1 RS-3 B3-1 RS-3 RS-3 RS-3 RS-3 RS-3 RS-3 RS-3 RS-3 | 16 ENGLEWOOD 16 WEST ENGLEWOOD 16 WEST ENGLEWOOD 16 NEW CITY 16 WEST ENGLEWOOD 16 NEW CITY 16 ENGLEWOOD 16 MEST ENGLEWOOD 16 ENGLEWOOD 16 WEST ENGLEWOOD 16 ENGLEWOOD 16 ENGLEWOOD 16 ENGLEWOOD 16 ENGLEWOOD 16 ENGLEWOOD 16 WEST ENGLEWOOD 16 ENGLEWOOD 16 ENGLEWOOD 16 ENGLEWOOD 16 ENGLEWOOD 16 ENGLEWOOD 16 WEST ENGLEWOOD 16 NEW CITY 16 WEST ENGLEWOOD 16 ENGLEWOOD 16 ENGLEWOOD | Unverified - Partially Verified - | |
| 20-17-400-028-0000 20-17-403-005-0000 20-17-304-005-0000 20-17-304-005-0000 20-17-304-005-0000 20-17-304-005-0000 20-17-206-027-0000 20-17-226-027-0000 20-17-211-012-0000 20-17-408-026-0000 20-17-408-026-0000 20-17-408-026-0000 20-17-408-026-0000 20-17-408-026-0000 20-19-113-013-0000 20-19-113-013-0000 20-19-129-026-0000 20-19-129-026-0000 20-17-408-026-0000 20-17-408-026-0000 20-17-408-026-0000 20-17-408-026-0000 20-17-428-026-0000 20-17-129-010-0000 20-17-129-010-0000 20-17-129-010-0000 20-17-129-010-0000 20-17-129-0000 20-17-129-0000 20-17-129-0000 20-17-129-0000 20-17-129-0000 20-17-129-0000 20-17-129-0000 20-17-129-0000 20-17-129-0000 20-17-129-0000 20-17-304-0000 20-17-304-0000 20-17-304-0000 20-17-304-0000 20-17-304-0000 20-17-304-00000 20-17-332-029-0000 20-17-332-029-0000 20-17-332-029-0000 20-17-1304-00000 20-20-100-0000 20-20-100-0000 20-20-100-0000 20-20-116-0000 20-20-209-016-00000 20-19-403-016-00000 20-19-403-016-00000 20-19-403-016-00000 20-19-403-016-00000 20-19-403-016-00000 20-19-403-016-00000 20-19-403-016-00000 20-19-403-016-00000 20-19-403-016-00000 | 5995 K RACINE AVE 1009 W 59TH ST 1517 W 59TH ST 1517 W 59TH ST 2006 W 68TH PI 5832 S CARPENTER ST 6321 S MARSHFIELD AVE 6816 S MAY ST 6321 S MARSHFIELD AVE 6816 S MAY ST 6601 S ASHLAND AVE 1152 W 61ST ST 6001 S ASHLAND AVE 1152 W 61ST ST 6018 S ABENDEN ST 6435 S HOYNE AVE 5121 S JUSTINE ST 5392 S ASHLAND AVE 5302 S ASHLAND AVE 6508 S DAMEN AVE 6508 S DAMEN AVE 6608 S DAMEN AVE 6608 S DAMEN AVE 5302 S ASHLAND AVE 5302 S ASHLAND AVE 5302 S ASHLAND AVE 5302 S ASHLAND SE 6635 S SEELEY AVE 6001 S CARPENTER ST 6729 S RACINE AVE 5749 S THROOP ST 6638 S JUSTINE ST 6838 S JUSTINE ST 5842 S CARPENTER ST 1110 W 59TH ST 5534 S ABENDEEN ST 5534 S ABENDEEN ST 5534 S ABENDEEN ST 5534 S ABENDEEN ST 5535 ST HOOP ST 1349 W 59TH ST 15508 W 59TH ST 15509 W 51ST ST 1535 W 63RD ST 15159 W 51ST ST 1538 W 69TH ST 1222 W 63RD ST 5711 S ASHLAND AVE 6830 S CARPENTER ST 6443 S MAY ST 6733 S HONORE ST | Owned by City Ow | B3-1 RS-3 RS-3 RS-3 RS-3 RS-3 RS-3 RS-3 RS-3 | 16 ENGLEWOOD 16 WEST ENGLEWOOD 16 WEST ENGLEWOOD 16 ENGLEWOOD 16 ENGLEWOOD 16 ENGLEWOOD 16 WEST ENGLEWOOD 16 WEST ENGLEWOOD 16 ENGLEWOOD 16 ENGLEWOOD 16 WEST ENGLEWOOD 16 NEW CITY 16 WEST ENGLEWOOD 16 NEST ENGLEWOOD 16 NEST ENGLEWOOD 16 WEST ENGLEWOOD 16 WEST ENGLEWOOD | Unverified - Partially Verified - Vinverified - Vinverifie | |
| 20-17-400-028-0000 20-17-403-005-0000 20-18-431-003-0000 20-17-304-005-0000 20-17-304-005-0000 20-17-301-004-0000 20-17-301-004-0000 20-17-226-027-0000 20-17-226-027-0000 20-17-211-012-0000 20-17-417-022-0000 20-17-417-022-0000 20-17-408-026-0000 20-17-409-026-0000 20-17-409-026-0000 20-17-100-011-0000 20-17-100-011-0000 20-17-100-011-0000 20-17-121-010-0000 20-17-121-010-0000 20-17-121-010-0000 20-17-121-010-0000 20-17-121-010-0000 20-17-121-010-0000 20-17-121-010-0000 20-17-121-010-0000 20-17-121-010-0000 20-17-121-010-0000 20-17-121-010-0000 20-17-121-010-0000 20-17-121-010-0000 20-17-121-010-0000 20-17-121-010-0000 20-17-121-010-0000 20-17-121-010-0000 20-17-114-010-0000 20-17-114-010-0000 20-17-114-010-0000 20-17-114-010-0000 20-17-114-010-0000 20-17-114-010-0000 20-17-114-010-0000 20-17-114-010-0000 20-17-114-010-0000 20-17-114-010-0000 20-17-114-010-0000 20-17-114-010-0000 20-17-114-010-0000 20-17-114-010-0000 20-17-114-010-0000 20-17-116-010-0000 20-17-116-010-0000 20-17-116-000000 20-17-116-00000000 20-17-116-00000000 20-20-016-0000 | 5959 S RACINE AVE 1009 W 59TH ST 6207 S MARSHFIELD AVE 1345 W 59TH ST 1517 W 59TH ST 1517 W 59TH ST 1517 W 59TH ST 1517 W 59TH ST 16321 S MARSHFIELD AVE 6816 S MAY ST 6321 S MARSHFIELD AVE 6816 S MAY ST 6631 S CARPENTER ST 6149 S MAY ST 6618 S CARPENTER ST 6149 S MAY ST 6018 S ABERDEEN ST 6435 S HOYNE AVE 5121 S JUSTINE ST 5539 S ASHLAND AVE 5121 S JUSTINE ST 5539 S ASHLAND AVE 6608 S DAMEN AVE 5302 S ASHLAND AVE 6714 S GREEN ST 1036 W 69TH ST 1036 W 69TH ST 6635 S SEELEY AVE 6001 S CARPENTER ST 1072 S RACINE AVE 5749 S THROOP ST 6638 S JUSTINE ST 5842 S CARPENTER ST 1110 W 59TH ST 5633 S HOROD ST 1110 W 59TH ST 5633 S THROOP ST 1509 W 51ST ST 1509 W 51ST ST 1509 W 51ST ST 1509 W 51ST ST 1535 W 63RD ST 15135 W 63RD ST 15135 W 63RD ST 51153 S PAULINA ST 1548 W 69TH ST 1522 W 63RD ST 5711 S ASHLAND AVE 6830 S CARPENTER ST | Owned by City Ow | B3-1 RS-3 B3-1 RS-3 RS-3 RS-3 RS-3 RS-3 RS-3 RS-3 RS-3 | 16 ENGLEWOOD 16 WEST ENGLEWOOD 16 WEST ENGLEWOOD 16 NEW CITY 16 WEST ENGLEWOOD 16 NEW CITY 16 ENGLEWOOD 16 MEST ENGLEWOOD 16 ENGLEWOOD 16 WEST ENGLEWOOD 16 ENGLEWOOD 16 ENGLEWOOD 16 ENGLEWOOD 16 ENGLEWOOD 16 ENGLEWOOD 16 WEST ENGLEWOOD 16 ENGLEWOOD 16 ENGLEWOOD 16 ENGLEWOOD 16 ENGLEWOOD 16 ENGLEWOOD 16 WEST ENGLEWOOD 16 NEW CITY 16 WEST ENGLEWOOD 16 ENGLEWOOD 16 ENGLEWOOD | Unverified - Partially Verified - | |

| 20-07-408-029-0000 | 5210 S WINCHESTER AVE | Owned by City - | RS-3 | 16 NEW CITY | Unverified | - | - |
|------------------------------------------|----------------------------------------|---------------------------------|--------------|--------------------------------------|--------------------------|---|---|
| 20-20-301-034-0000 | 6726 S LAFLIN ST | Owned by City - | RS-3 | 16 WEST ENGLEWOOD | Unverified | - | - |
| 20-19-207-007-0000 | 6333 S MARSHFIELD AVE | Owned by City - | RS-3 | 16 WEST ENGLEWOOD | Unverified | - | - |
| 20-17-304-008-0000 | 1339 W 59TH ST | Owned by City - | RS-3 | 16 WEST ENGLEWOOD | Unverified | - | - |
| 20-17-114-029-0000 | 5610 S ELIZABETH ST | Owned by City - | RS-3 | 16 WEST ENGLEWOOD | Partially Verified | - | - |
| 20-08-301-021-0000 | 5135 S JUSTINE ST | Owned by City - | RS-3 | 16 NEW CITY | Unverified | - | - |
| 20-20-309-033-0000 | 6836 S LAFLIN ST | Owned by City - | RS-3 | 16 WEST ENGLEWOOD | Unverified | - | - |
| 20-07-305-056-0000 | 2032 W 52ND ST | Owned by City - | RS-3 | 16 NEW CITY | Unverified | - | - |
| 20-20-201-003-0000 | 1121 W 63RD ST | Owned by City - | C1-2 | 16 ENGLEWOOD | Unverified | - | - |
| 20-07-418-035-0000 | 5328 S HONORE ST | Owned by City - | RS-3 | 16 NEW CITY | Unverified | - | - |
| 20-08-301-013-0000 | 5119 S JUSTINE ST | Owned by City - | RS-3 | 16 NEW CITY | Unverified | - | _ |
| 20-07-408-047-0000 | 5256 S WINCHESTER AVE | Owned by City - | RS-3 | 16 NEW CITY | Unverified | - | - |
| 20-08-312-019-0000 | 5357 S ASHLAND AVE | Owned by City - | C1-2 | 16 NEW CITY | Unverified | - | - |
| 20-17-426-009-0000 | 6223 S ABERDEEN ST | Owned by City - | RS-3 | 16 ENGLEWOOD | Unverified | - | - |
| 20-17-202-013-0000 | 5529 S ABERDEEN ST | Owned by City - | RS-3 | 16 ENGLEWOOD | Unverified | - | _ |
| 20-17-301-010-0000 | 1501 W 59TH ST | Owned by City - | B3-1 | 16 WEST ENGLEWOOD | Unverified | - | _ |
| 20-20-110-038-0000 | 6436 S BISHOP ST | Owned by City - | RS-3 | 16 WEST ENGLEWOOD | Partially Verified | - | _ |
| 20-17-120-036-0000 | 5728 S ADA ST | Owned by City - | RS-3 | 16 WEST ENGLEWOOD | Unverified | - | _ |
| 20-17-110-019-0000 | 5647 S LAFLIN ST | Owned by City - | RS-3 | 16 WEST ENGLEWOOD | Partially Verified | - | _ |
| 20-17-426-021-0000 | 6208 S CARPENTER ST | Owned by City - | RS-3 | 16 ENGLEWOOD | Unverified | - | _ |
| 20-07-409-033-0000 | 5222 S WOLCOTT AVE | Owned by City - | RS-3 | 16 NEW CITY | Unverified | - | _ |
| 20-17-315-029-0000 | 6022 S RACINE AVE | Owned by City - | B1-1 | 16 WEST ENGLEWOOD | Partially Verified | - | _ |
| 20-20-210-023-0000 | 6406 S CARPENTER ST | Owned by City - | RS-3 | 16 ENGLEWOOD | Unverified | - | _ |
| 20-08-317-006-0000 | 5413 S JUSTINE ST | Owned by City - | RS-3 | 16 NEW CITY | Unverified | - | - |
| 20-17-418-005-0000 | 1047 W 61ST ST | Owned by City - | RS-3 | 16 ENGLEWOOD | Partially Verified | - | - |
| 20-19-112-015-0000 | 6441 S HAMILTON AVE | Owned by City - | RS-3 | 16 WEST ENGLEWOOD | Unverified | - | _ |
| 20-19-313-010-0000 | 6823 S BELL AVE | Owned by City - | M1-1 | 16 CHICAGO LAWN | Unverified | - | _ |
| 20-17-219-010-0000 | 5723 S CARPENTER ST | Owned by City - | RS-3 | 16 ENGLEWOOD | Unverified | - | _ |
| 20-17-103-006-0000 | 1401 W GARFIELD BLVD | Owned by City - | B3-2 | 16 WEST ENGLEWOOD | Unverified | - | _ |
| 20-17-222-027-0000 | 5726 S GREEN ST | Owned by City - | RS-3 | 16 ENGLEWOOD | Partially Verified | - | _ |
| 20-20-303-021-0000 | 6743 S BISHOP ST | Owned by City - | RS-3 | 16 WEST ENGLEWOOD | Unverified | - | _ |
| 20-20-208-047-0000 | 6450 S MAY ST | Owned by City - | RS-3 | 16 ENGLEWOOD | Unverified | = | _ |
| 20-20-111-012-0000 | 6429 S BISHOP ST | Owned by City - | RS-3 | 16 WEST ENGLEWOOD | Unverified | - | _ |
| 20-19-112-031-0000 | 6420 S HOYNE AVE | Owned by City - | RS-3 | 16 WEST ENGLEWOOD | Unverified | = | _ |
| 20-07-419-003-0000 | 5305 S HONORE ST | Owned by City - | RS-3 | 16 NEW CITY | Unverified | = | _ |
| 20-17-224-004-0000 | 5835 S RACINE AVE | Owned by City - | M1-1 | 16 ENGLEWOOD | Unverified | _ | _ |
| 20-17-318-013-0000 | 6129 S LAFLIN ST | Owned by City - | RS-3 | 16 WEST ENGLEWOOD | Partially Verified | = | _ |
| 20-17-122-045-0000 | 5752 S ELIZABETH ST | Owned by City - | RS-3 | 16 WEST ENGLEWOOD | Unverified | _ | _ |
| 20-19-308-008-0000 | 2107 W 67TH PL | Owned by City - | RS-2 | 16 WEST ENGLEWOOD | Unverified | _ | _ |
| 20-17-110-021-0000 | 1458 W 57TH ST | Owned by City - | RS-3 | 16 WEST ENGLEWOOD | Unverified | _ | _ |
| 20-20-225-027-0000 | 6620 S ABERDEEN ST | Owned by City - | RS-3 | 16 ENGLEWOOD | Unverified | _ | _ |
| 20-18-222-038-0000 | 5740 S MARSHFIELD AVE | Owned by City - | RS-3 | 16 WEST ENGLEWOOD | Unverified | | |
| 20-17-301-008-0000 | 1507 W 59TH ST | Owned by City - | B3-1 | 16 WEST ENGLEWOOD | Partially Verified | | |
| 20-18-222-020-0000 | 5751 S PAULINA ST | Owned by City - | RS-3 | 16 WEST ENGLEWOOD | Partially Verified | _ | _ |
| 20-17-300-041-0000 | 5953 S ASHLAND AVE | Owned by City - | C1-2 | 16 WEST ENGLEWOOD | Unverified | _ | _ |
| 20-20-202-032-0000 | 6338 S CARPENTER ST | Owned by City - | RS-3 | 16 ENGLEWOOD | Unverified | _ | _ |
| 20-17-129-019-0000 | 5812 S THROOP ST | Owned by City - | M1-1 | 16 WEST ENGLEWOOD | Partially Verified | _ | _ |
| 20-17-211-015-0000 | 5639 S CARPENTER ST | Owned by City - | RS-3 | 16 ENGLEWOOD | Unverified | _ | _ |
| 20-17-402-038-0000 | 5936 S CARPENTER ST | Owned by City - | RS-3 | 16 ENGLEWOOD | Partially Verified | = | _ |
| 20-17-125-033-0000 | 5856 S LAFLIN ST | Owned by City - | M1-1 | 16 WEST ENGLEWOOD | Partially Verified | - | _ |
| 20-17-327-010-0000 | 6233 S LAFLIN ST | Owned by City - | RS-3 | 16 WEST ENGLEWOOD | Partially Verified | - | _ |
| 20-17-418-010-0000 | 6111 S ABERDEEN ST | Owned by City - | RS-3 | 16 ENGLEWOOD | Partially Verified | - | - |
| 20-20-225-036-0000 | 6644 S ABERDEEN ST | Owned by City - | RS-3 | 16 ENGLEWOOD | Unverified | - | - |
| 20-17-424-018-0000 | 6210 S MAY ST | Owned by City - | RS-3 | 16 ENGLEWOOD | Partially Verified | - | - |
| 20-17-109-014-0000 | 5637 S JUSTINE ST | Owned by City - | RS-3 | 16 WEST ENGLEWOOD | Unverified | - | - |
| 20-17-426-020-0000 | 6206 S CARPENTER ST | Owned by City - | RS-3 | 16 ENGLEWOOD | Unverified | - | - |
| 20-18-222-026-0000 | 5708 S MARSHFIELD AVE | Owned by City - | RS-3 | 16 WEST ENGLEWOOD | Unverified | - | - |
| 20-17-427-032-0000 | 6238 S MORGAN ST | Owned by City - | RS-3 | 16 ENGLEWOOD | Unverified | - | - |
| 20-17-230-009-0000 | 5819 S PEORIA ST | Owned by City - | RS-3 | 16 ENGLEWOOD | Unverified | - | - |
| 20-17-110-048-0000 | 5656 S BISHOP ST | Owned by City - | RS-3 | 16 WEST ENGLEWOOD | Unverified | = | - |
| 20-18-207-003-0000 | 1619 W GARFIELD BLVD | Owned by City - | B3-2 | 16 WEST ENGLEWOOD | Unverified | = | - |
| 20-08-308-040-0000 | 5252 S JUSTINE ST | Owned by City - | RS-3 | 16 NEW CITY | Unverified | = | - |
| 20-17-109-043-0000 | 5654 S LAFLIN ST | Owned by City - | RS-3 | 16 WEST ENGLEWOOD | Unverified | = | - |
| 20-17-408-006-0000 | 6017 S RACINE AVE | Owned by City - | B1-1 | 16 ENGLEWOOD | Unverified | - | - |
| 20-19-406-011-0000 | 6719 S PAULINA ST | Owned by City - | RS-3 | 16 WEST ENGLEWOOD | Partially Verified | - | - |
| 20-17-316-005-0000 | 6113 S ASHLAND AVE | Owned by City - | B3-2 | 16 WEST ENGLEWOOD | Partially Verified | - | - |
| 20-17-408-045-0000 | 1140 W 61ST ST | Owned by City - | RS-3 | 16 ENGLEWOOD | Unverified | - | - |
| 20-19-122-020-0000 | 6551 S SEELEY AVE | Owned by City - | RS-3 | 16 WEST ENGLEWOOD | Unverified | - | - |
| 20-20-111-009-0000 | 6421 S BISHOP ST | Owned by City - | RS-3 | 16 WEST ENGLEWOOD | Unverified | - | - |
| 20-07-418-045-0000 | 5354 S HONORE ST | Owned by City - | RS-3 | 16 NEW CITY | Unverified | - | - |
| 20-18-431-015-0000 | 6239 S MARSHFIELD AVE | Owned by City - | RS-3 | 16 WEST ENGLEWOOD | Unverified | - | - |
| 20-17-208-011-0000 | 5627 S RACINE AVE | Owned by City - | RS-3 | 16 ENGLEWOOD | Partially Verified | - | - |
| 20-20-101-041-0000 | 6350 S LAFLIN ST | Owned by City - | RS-3 | 16 WEST ENGLEWOOD | Unverified | - | - |
| 20-07-415-003-0000 | 5209 S MARSHFIELD AVE | Owned by City - | RS-3 | 16 NEW CITY | Unverified | = | - |
| 20-17-427-002-0000 | 6203 S CARPENTER ST | Owned by City - | RS-3 | 16 ENGLEWOOD | Partially Verified | - | - |
| 20-17-119-016-0000 | 5739 S BISHOP ST | Owned by City - | RS-3 | 16 WEST ENGLEWOOD | Unverified | = | - |
| 20-17-122-032-0000 | 5719 S ELIZABETH ST | Owned by City - | RS-3 | 16 WEST ENGLEWOOD | Partially Verified | - | - |
| 20-17-223-016-0000 | 5751 S GREEN ST | Owned by City - | RS-3 | 16 ENGLEWOOD | Unverified | = | - |
| 20-18-214-040-0000 | 5642 S MARSHFIELD AVE | Owned by City - | RS-3 | 16 WEST ENGLEWOOD | Unverified | = | - |
| 20-17-202-021-0000 | 5518 S CARPENTER ST | Owned by City - | RS-3 | 16 ENGLEWOOD | Unverified | - | - |
| 20-18-215-016-0000 | 5641 S MARSHFIELD AVE | Owned by City - | RS-3 | 16 WEST ENGLEWOOD | Partially Verified | = | - |
| 20-08-301-018-0000 | 5129 S JUSTINE ST | Owned by City - | RS-3 | 16 NEW CITY | Unverified | - | - |
| 20-07-400-035-0000 | 5144 S WINCHESTER AVE | Owned by City - | RS-3 | 16 NEW CITY | Unverified | - | - |
| 20-17-230-028-0000 | 850 W 59TH ST | Owned by City - | C1-1 | 16 ENGLEWOOD | Unverified | - | - |
| 20-17-130-022-0000 | 5841 S THROOP ST | Owned by City - | M1-1 | 16 WEST ENGLEWOOD | Unverified | - | - |
| 20-17-213-001-0000 | 5601 S SANGAMON ST | Owned by City - | RS-3 | 16 ENGLEWOOD | Unverified | - | - |
| 20-17-118-047-0000 | 5758 S BISHOP ST | Owned by City - | RS-3 | 16 WEST ENGLEWOOD | Partially Verified | - | - |
| 20-18-416-023-0000 | 6100 S WINCHESTER AVE | Owned by City - | RS-3 | 16 WEST ENGLEWOOD | Partially Verified | Ē | - |
| 20-20-111-011-0000 | 6425 S BISHOP ST | Owned by City - | RS-3 | 16 WEST ENGLEWOOD | Unverified | Ē | - |
| 20-18-230-002-0000 | 5803 S PAULINA ST | Owned by City - | RS-3 | 16 WEST ENGLEWOOD | Unverified | - | - |
| 20-17-425-039-0000 | 1110 W 63RD ST | Owned by City - | C1-2 | 16 ENGLEWOOD | Unverified | - | - |
| 20-17-219-006-0000 | 5713 S CARPENTER ST | Owned by City - | RS-3 | 16 ENGLEWOOD | Partially Verified | - | - |
| 20-20-201-047-0000 | 6356 S ABERDEEN ST | Owned by City - | RS-3 | 16 ENGLEWOOD | Unverified | - | - |
| 20-07-410-034-0000 | 5230 S HONORE ST | Owned by City - | RS-3 RS-3 | 16 NEW CITY | Unverified | - | - |
| 20-17-103-009-0000 | 5519 S BISHOP ST | Owned by City - | RS-3 RS-3 | 16 WEST ENGLEWOOD | Unverified | - | - |
| 20-07-418-001-0000 | 5301 S WOLCOTT AVE | Owned by City - | | 16 NEW CITY 16 WEST ENGLEWOOD | Unverified | | - |
| 20-19-107-036-0000 | 6340 S DAMEN AVE | Owned by City - Owned by City - | RS-3 RS-3 | 16 WEST ENGLEWOOD 16 WEST ENGLEWOOD | Unverified Unverified | | - |
| 20-20-110-024 0000 | 6402 S BISHOP ST | | RS-3 RS-3 | 16 WEST ENGLEWOOD 16 WEST ENGLEWOOD | Unverified | | - |
| 20-20-110-024-0000 | 6758 S ILISTINE ST | | | | | | |
| 20-20-300-044-0000 | 6758 S JUSTINE ST 6825 S RACINE AVE | Owned by City - Owned by City - | | | | - | - |
| 20-20-300-044-0000 20-20-416-008-0000 | 6825 S RACINE AVE | Owned by City - | RS-3 | 16 ENGLEWOOD | Partially Verified | - | - |
| 20-20-300-044-0000 | | | | | | - | - |

| 20-20-210-040-0000 | 6446 S CARPENTER ST | Owned by City - | RS-3 | 16 ENGLEWOOD | Partially Verified | | |
|--------------------|-----------------------|-----------------|---------|-------------------|--------------------|---|---|
| 20-07-410-026-0000 | 5210 S HONORE ST | Owned by City - | RS-3 | 16 NEW CITY | Unverified | | |
| 20-07-417-009-0000 | 5323 S WINCHESTER AVE | Owned by City - | RS-3 | 16 NEW CITY | Unverified | | |
| 20-17-102-009-0000 | 1435 W GARFIELD BLVD | Owned by City - | RT-4 | 16 WEST ENGLEWOOD | Unverified | | |
| 20-17-416-003-0000 | 6107 S RACINE AVE | Owned by City - | RS-3 | 16 ENGLEWOOD | Partially Verified | | |
| 20-07-409-029-0000 | 5214 S WOLCOTT AVE | Owned by City - | RS-3 | 16 NEW CITY | Unverified | | |
| 20-17-417-035-0000 | 6148 S ABERDEEN ST | Owned by City - | RS-3 | 16 ENGLEWOOD | Partially Verified | | |
| 20-17-423-051-0000 | 806 W 63RD ST | Owned by City - | PD 1227 | 16 ENGLEWOOD | Unverified | | |
| 20-17-401-033-0000 | 5922 S ABERDEEN ST | Owned by City - | RS-3 | 16 ENGLEWOOD | Unverified | | |
| 20-17-226-040-0000 | 1036 W 59TH ST | Owned by City - | B3-1 | 16 ENGLEWOOD | Partially Verified | | |
| 20-17-402-036-0000 | 5932 S CARPENTER ST | Owned by City - | RS-3 | 16 ENGLEWOOD | Unverified | | |
| 20-20-201-006-0000 | 1113 W 63RD ST | Owned by City - | C1-2 | 16 ENGLEWOOD | Unverified | | |
| 20-17-109-022-0000 | 5659 S JUSTINE ST | Owned by City - | RS-3 | 16 WEST ENGLEWOOD | Unverified | | |
| 20-20-200-027-0000 | 6320 S MAY ST | Owned by City - | RS-3 | 16 ENGLEWOOD | Unverified | | |
| 20-07-418-014-0000 | 5335 S WOLCOTT AVE | Owned by City - | RS-3 | 16 NEW CITY | Unverified | - | |
| 20-17-229-027-0000 | 5842 S PEORIA ST | Owned by City - | RS-3 | 16 ENGLEWOOD | Unverified | | |
| 20-17-427-001-0000 | 6201 S CARPENTER ST | Owned by City - | RS-3 | 16 ENGLEWOOD | Unverified | - | |
| 20-17-418-025-0000 | 6153 S ABERDEEN ST | Owned by City - | RS-3 | 16 ENGLEWOOD | Unverified | - | |
| 20-17-332-028-0000 | 1226 W 63RD ST | Owned by City - | C1-2 | 16 WEST ENGLEWOOD | Unverified | | |
| 20-20-104-001-0000 | 1357 W 63RD ST | Owned by City - | PD 911 | 16 WEST ENGLEWOOD | Unverified | | |
| 20-07-305-059-0000 | 2024 W 52ND ST | Owned by City - | RS-3 | 16 NEW CITY | Unverified | | |
| 20-17-130-021-0000 | 5839 S THROOP ST | Owned by City - | M1-1 | 16 WEST ENGLEWOOD | Unverified | | |
| 20-20-225-035-0000 | 6642 S ABERDEEN ST | Owned by City - | RS-3 | 16 ENGLEWOOD | Unverified | | |
| 20-17-118-028-0000 | 5545 S BISHOP ST | Owned by City - | RS-3 | 16 WEST ENGLEWOOD | Unverified | - | |
| 20-20-102-040-0000 | 6348 S BISHOP ST | Owned by City - | RS-3 | 16 WEST ENGLEWOOD | Unverified | | |
| 20-17-424-029-0000 | 6238 S MAY ST | Owned by City - | RS-3 | 16 ENGLEWOOD | Unverified | | |
| 20-17-110-032-0000 | 5612 S BISHOP ST | Owned by City - | RS-3 | 16 WEST ENGLEWOOD | Unverified | | |
| 20-17-332-014-0000 | 6239 S ELIZABETH ST | Owned by City - | RS-3 | 16 WEST ENGLEWOOD | Unverified | | |
| 20-17-109-041-0000 | 5650 S LAFLIN ST | Owned by City - | RS-3 | 16 WEST ENGLEWOOD | Unverified | | |
| 20-17-401-036-0000 | 5928 S ABERDEEN ST | Owned by City - | RS-3 | 16 ENGLEWOOD | Partially Verified | | |
| 20-17-102-034-0000 | 5544 S BISHOP ST | Owned by City - | RS-3 | 16 WEST ENGLEWOOD | Unverified | | |
| 20-18-222-028-0000 | 5712 S MARSHFIELD AVE | Owned by City - | RS-3 | 16 WEST ENGLEWOOD | Unverified | | |
| 20-17-127-001-0000 | 5801 S BISHOP ST | Owned by City - | RS-3 | 16 WEST ENGLEWOOD | Unverified | | |
| 20-17-222-003-0000 | 5709 S PEORIA ST | Owned by City - | RS-3 | 16 ENGLEWOOD | Unverified | _ | |
| 20-17-109-039-0000 | 5646 S LAFLIN ST | Owned by City - | RS-3 | 16 WEST ENGLEWOOD | Unverified | _ | |
| 20-17-401-041-0000 | 5942 S ABERDEEN ST | Owned by City - | RS-3 | 16 ENGLEWOOD | Unverified | _ | |
| 20-17-425-004-0000 | 6209 S MAY ST | Owned by City - | RS-3 | 16 ENGLEWOOD | Unverified | _ | |
| 20-17-419-015-0000 | 6131 S CARPENTER ST | Owned by City - | RS-3 | 16 ENGLEWOOD | Unverified | _ | |
| 20-17-401-040-0000 | 5940 S ABERDEEN ST | Owned by City - | RS-3 | 16 ENGLEWOOD | Unverified | _ | |
| 20-07-424-033-0000 | 5438 S WINCHESTER AVE | Owned by City - | RS-3 | 16 NEW CITY | Unverified | | |
| 20-19-401-030-0000 | 6720 S WOLCOTT AVE | Owned by City - | RS-3 | 16 WEST ENGLEWOOD | Unverified | | |
| 20-17-115-040-0000 | 5640 S RACINE AVE | Owned by City - | B1-1 | 16 WEST ENGLEWOOD | Unverified | | |
| 20-17-400-012-0000 | 5919 S RACINE AVE | Owned by City - | RS-3 | 16 ENGLEWOOD | Partially Verified | | |
| 20-07-417-042-0000 | 5342 S WOLCOTT AVE | Owned by City - | RS-3 | 16 NEW CITY | Unverified | | |
| 20-17-330-021-0000 | 1314 W 63RD ST | Owned by City - | RS-3 | 16 WEST ENGLEWOOD | Unverified | | |
| 20-17-410-014-0000 | 6039 S ABERDEEN ST | Owned by City - | RS-3 | 16 ENGLEWOOD | Unverified | | |
| 20-20-410-042-0000 | 1034 W 69TH ST | Owned by City - | RS-3 | 16 ENGLEWOOD | Unverified | | |
| 20-08-308-039-0000 | 5250 S JUSTINE ST | Owned by City - | RS-3 | 16 NEW CITY | Unverified | | |
| 20-17-122-031-0000 | 5718 S ELIZABETH ST | Owned by City - | RS-3 | 16 WEST ENGLEWOOD | Unverified | _ | |
| 20-17-213-018-0000 | 5600 S PEORIA ST | Owned by City - | RS-3 | 16 ENGLEWOOD | Partially Verified | _ | |
| 20-17-419-010-0000 | 6119 S CARPENTER ST | Owned by City - | RS-3 | 16 ENGLEWOOD | Partially Verified | _ | |
| 20-17-224-023-0000 | 1152 W 59TH ST | Owned by City - | C1-1 | 16 ENGLEWOOD | Partially Verified | _ | |
| 20-07-423-028-0000 | 5308 S ASHLAND AVE | Owned by City - | C1-2 | 16 NEW CITY | Unverified | | |
| 20-07-425-002-0000 | 5403 S WINCHESTER AVE | Owned by City - | RS-3 | 16 NEW CITY | Unverified | _ | |
| 20-07-425-010-0000 | 5425 S WINCHESTER AVE | Owned by City - | RS-3 | 16 NEW CITY | Unverified | _ | |
| 20-17-408-041-0000 | 1150 W 61ST ST | Owned by City - | RS-3 | 16 ENGLEWOOD | Unverified | | |
| 20-17-121-024-0000 | 5700 S THROOP ST | Owned by City - | RS-3 | 16 WEST ENGLEWOOD | Partially Verified | | |
| 20-07-424-010-0000 | 5427 S DAMEN AVE | Owned by City - | RS-3 | 16 NEW CITY | Unverified | | |
| 20-17-315-041-0000 | 6052 S RACINE AVE | Owned by City - | B3-1 | 16 WEST ENGLEWOOD | Unverified | | |
| 20-20-300-012-0000 | 6733 S ASHLAND AVE | Owned by City - | B3-2 | 16 WEST ENGLEWOOD | Partially Verified | | |
| 20-07-422-032-0000 | 5320 S MARSHFIELD AVE | Owned by City - | RS-3 | 16 NEW CITY | Unverified | | |
| 20-07-417-021-0000 | 5351 S WINCHESTER AVE | Owned by City - | RS-3 | 16 NEW CITY | Unverified | - | |
| 20-17-200-006-0000 | 1141 W GARFIELD BLVD | Owned by City - | B3-2 | 16 ENGLEWOOD | Unverified | - | |
| 20-17-229-031-0000 | 916 W 59TH ST | Owned by City - | B3-1 | 16 ENGLEWOOD | Partially Verified | - | |
| 20-17-400-008-0000 | 1139 W 59TH ST | Owned by City - | B3-1 | 16 ENGLEWOOD | Partially Verified | - | |
| 20-07-411-014-0000 | 5237 S HONORE ST | Owned by City - | RS-3 | 16 NEW CITY | Unverified | - | |
| 20-17-119-010-0000 | 5725 S BISHOP ST | Owned by City - | RS-3 | 16 WEST ENGLEWOOD | Unverified | - | |
| 20-17-329-036-0000 | 1334 W 63RD ST | Owned by City - | PD 911 | 16 WEST ENGLEWOOD | Partially Verified | - | |
| 20-20-110-033-0000 | 6426 S BISHOP ST | Owned by City - | RS-3 | 16 WEST ENGLEWOOD | Unverified | - | |
| 20-17-401-037-0000 | 5932 S ABERDEEN ST | Owned by City - | RS-3 | 16 ENGLEWOOD | Unverified | - | |
| 20-18-214-013-0000 | 5633 S PAULINA ST | Owned by City - | RS-3 | 16 WEST ENGLEWOOD | Unverified | - | |
| 20-17-314-030-0000 | 6026 S ELIZABETH ST | Owned by City - | RS-3 | 16 WEST ENGLEWOOD | Unverified | - | |
| 20-07-402-018-0000 | 5135 S WOLCOTT AVE | Owned by City - | RS-3 | 16 NEW CITY | Unverified | - | |
| 20-20-210-039-0000 | 6444 S CARPENTER ST | Owned by City - | RS-3 | 16 ENGLEWOOD | Partially Verified | - | |
| 20-17-419-001-0000 | 1023 W 61ST ST | Owned by City - | RS-3 | 16 ENGLEWOOD | Partially Verified | | - |
| 20-20-115-002-0000 | 6503 S BISHOP ST | Owned by City - | RS-3 | 16 WEST ENGLEWOOD | Unverified | - | |
| 20-20-209-041-0000 | 6450 S ABERDEEN ST | Owned by City - | RS-3 | 16 ENGLEWOOD | Unverified | - | |
| 20-20-201-017-0000 | 6335 S MAY ST | Owned by City - | RS-3 | 16 ENGLEWOOD | Unverified | - | |
| 20-17-209-042-0000 | 5648 S ABERDEEN ST | Owned by City - | RS-3 | 16 ENGLEWOOD | Unverified | - | |
| 20-07-423-027-0000 | 5306 S ASHLAND AVE | Owned by City - | C1-2 | 16 NEW CITY | Unverified | - | |
| 20-17-219-042-0000 | 5748 S MORGAN ST | Owned by City - | RS-3 | 16 ENGLEWOOD | Partially Verified | - | |
| 20-07-416-025-0000 | 5304 S WINCHESTER AVE | Owned by City - | RS-3 | 16 NEW CITY | Unverified | - | |
| 20-07-431-009-0000 | 5421 S MARSHFIELD AVE | Owned by City - | RS-3 | 16 NEW CITY | Unverified | - | |
| 20-08-309-016-0000 | 5243 S JUSTINE ST | Owned by City - | RS-3 | 16 NEW CITY | Unverified | - | |
| 20-17-226-013-0000 | 5837 S ABERDEEN ST | Owned by City - | RS-3 | 16 ENGLEWOOD | Unverified | - | |
| 20-07-417-046-0000 | 5352 S WOLCOTT AVE | Owned by City - | RS-3 | 16 NEW CITY | Unverified | - | |
| 20-07-400-036-0000 | 5146 S WINCHESTER AVE | Owned by City - | RS-3 | 16 NEW CITY | Unverified | - | |
| 20-20-111-023-0000 | 6457 S BISHOP ST | Owned by City - | RS-3 | 16 WEST ENGLEWOOD | Partially Verified | - | |
| 20-20-201-002-0000 | 1123 W 63RD ST | Owned by City - | C1-2 | 16 ENGLEWOOD | Unverified | - | |
| 20-17-210-023-0000 | 1048 W 57TH ST | Owned by City - | RS-3 | 16 ENGLEWOOD | Unverified | - | |
| 20-17-408-032-0000 | 6032 S MAY ST | Owned by City - | RS-3 | 16 ENGLEWOOD | Partially Verified | - | |
| 20-17-118-025-0000 | 5704 S BISHOP ST | Owned by City - | RS-3 | 16 WEST ENGLEWOOD | Partially Verified | - | |
| 20-07-402-027-0000 | 5157 S WOLCOTT AVE | Owned by City - | RS-3 | 16 NEW CITY | Unverified | - | |
| 20-17-400-007-0000 | 1141 W 59TH ST | Owned by City - | B3-1 | 16 ENGLEWOOD | Unverified | - | |
| 20-17-218-025-0000 | 5702 S CARPENTER ST | Owned by City - | RS-3 | 16 ENGLEWOOD | Partially Verified | - | |
| 20-07-404-036-0000 | 5132 S HERMITAGE AVE | Owned by City - | RS-3 | 16 NEW CITY | Unverified | - | |
| 20-17-227-013-0000 | 5839 S CARPENTER ST | Owned by City - | RS-3 | 16 ENGLEWOOD | Partially Verified | - | |
| 20-17-312-044-0000 | 1336 W 61ST ST | Owned by City - | RS-3 | 16 WEST ENGLEWOOD | Unverified | - | |
| 20-17-423-046-0000 | 6126 S HALSTED ST | Owned by City - | B2-2 | 16 ENGLEWOOD | Unverified | - | |
| 20-17-400-029-0000 | 5918 S MAY ST | Owned by City - | RS-3 | 16 ENGLEWOOD | Partially Verified | - | |
| 20-17-100-013-0000 | 5543 S ASHLAND AVE | Owned by City - | B3-2 | 16 WEST ENGLEWOOD | Partially Verified | - | |
| | | | | | | | |

| 20-19-127-016-0000 | 6639 S HAMILTON AVE | Owned by City - | RS-3 | 16 WEST ENGLEWOOD | Unverified | - | - |
|------------------------------------------|-----------------------------------------|------------------------------------|----------------|-------------------------------------|------------------------------------------|---|---|
| 20-08-301-005-0000 | 1509 W 51ST ST | Owned by City - | B3-2 | 16 NEW CITY | Partially Verified | - | - |
| 20-20-102-037-0000 | 6340 S BISHOP ST | Owned by City - | RS-3 | 16 WEST ENGLEWOOD | Unverified | - | - |
| 20-20-401-006-0000 | 6713 S MAY ST | Owned by City - | RS-3 | 16 ENGLEWOOD | Unverified | - | - |
| 20-07-410-029-0000 | 5218 S HONORE ST | Owned by City - | RS-3 | 16 NEW CITY | Unverified | - | - |
| 20-19-116-003-0000 | 6507 S CLAREMONT AVE | Owned by City - | RS-2 | 16 CHICAGO LAWN | Unverified | - | - |
| 20-07-424-026-0000 | 5422 S WINCHESTER AVE | Owned by City - | RS-3 | 16 NEW CITY | Unverified | - | - |
| 20-20-200-029-0000 20-17-125-006-0000 | 6326 S MAY ST 5815 S JUSTINE ST | Owned by City - Owned by City - | RS-3 RS-3 | 16 ENGLEWOOD 16 WEST ENGLEWOOD | Partially Verified Partially Verified | - | - |
| 20-07-401-030-0000 | 5116 S WOLCOTT AVE | Owned by City - | RS-3 | 16 NEW CITY | Unverified | - | - |
| 20-07-401-030-0000 | 5350 S WOLCOTT AVE | Owned by City - | RS-3 | 16 NEW CITY | Unverified | - | - |
| 20-17-211-035-0000 | 5630 S MORGAN ST | Owned by City - | RS-3 | 16 ENGLEWOOD | Unverified | _ | _ |
| 20-18-431-010-0000 | 6227 S MARSHFIELD AVE | Owned by City - | RS-3 | 16 WEST ENGLEWOOD | Unverified | - | - |
| 20-20-210-024-0000 | 6408 S CARPENTER ST | Owned by City - | RS-3 | 16 ENGLEWOOD | Unverified | - | - |
| 20-17-124-023-0000 | 5814 S JUSTINE ST | Owned by City - | RS-3 | 16 WEST ENGLEWOOD | Unverified | - | - |
| 20-20-102-015-0000 | 6331 S LAFLIN ST | Owned by City - | RS-3 | 16 WEST ENGLEWOOD | Unverified | - | - |
| 20-17-226-020-0000 | 5806 S CARPENTER ST | Owned by City - | RS-3 | 16 ENGLEWOOD | Unverified | - | - |
| 20-20-201-029-0000 | 6320 S ABERDEEN ST | Owned by City - | RS-3 | 16 ENGLEWOOD | Partially Verified | - | - |
| 20-19-400-028-0000 | 6714 S WINCHESTER AVE | Owned by City - | RS-3 | 16 WEST ENGLEWOOD | Unverified | - | - |
| 20-08-309-003-0000 | 5215 S JUSTINE ST | Owned by City - | RS-3 | 16 NEW CITY | Unverified | - | - |
| 20-20-201-013-0000 | 6325 S MAY ST | Owned by City - | RS-3 | 16 ENGLEWOOD | Unverified | - | - |
| 20-17-416-044-0000 | 6105 S RACINE AVE | Owned by City - | RS-3 | 16 ENGLEWOOD | Partially Verified | - | - |
| 20-17-100-022-0000 20-19-406-016-0000 | 5540 S JUSTINE ST 6730 S PAULINA ST | Owned by City - Owned by City - | RS-3 PD 920 | 16 WEST ENGLEWOOD 16 WEST ENGLEWOOD | Unverified Partially Verified | - | - |
| 20-20-316-019-0000 | 6943 S ASHLAND AVE | Owned by City - | RS-2 | 16 WEST ENGLEWOOD | Unverified | | - |
| 20-17-125-016-0000 | 5802 S LAFLIN ST | Owned by City - | RS-3 | 16 WEST ENGLEWOOD | Partially Verified | - | |
| 20-17-217-053-0000 | 5729 S MAY ST | Owned by City - | RS-3 | 16 ENGLEWOOD | Unverified | - | _ |
| 20-19-313-015-0000 | 6841 S BELL AVE | Owned by City - | M1-1 | 16 CHICAGO LAWN | Unverified | - | - |
| 20-20-104-004-0000 | 1333 W 63RD ST | Owned by City - | PD 911 | 16 WEST ENGLEWOOD | Unverified | - | - |
| 20-17-400-002-0000 | 1153 W 59TH ST | Owned by City - | B3-1 | 16 ENGLEWOOD | Unverified | - | - |
| 20-17-113-007-0000 | 5617 S ADA ST | Owned by City - | RS-3 | 16 WEST ENGLEWOOD | Unverified | - | - |
| 20-17-203-006-0000 | 1005 W GARFIELD BLVD | Owned by City - | RT-4 | 16 ENGLEWOOD | Unverified | - | - |
| 20-20-402-013-0000 | 6733 S ABERDEEN ST | Owned by City - | RS-3 | 16 ENGLEWOOD | Unverified | - | - |
| 20-20-410-019-0000 | 6847 S ABERDEEN ST | Owned by City - | RS-3 | 16 ENGLEWOOD | Partially Verified | - | - |
| 20-19-107-043-0000 | 6321 S SEELEY AVE | Owned by City - | RS-3 | 16 WEST ENGLEWOOD | Unverified | - | - |
| 20-17-116-027-0000 | 5718 S JUSTINE ST | Owned by City - | RS-3 | 16 WEST ENGLEWOOD | Partially Verified | - | - |
| 20-17-114-017-0000 | 5641 S THROOP ST | Owned by City - | RS-3 | 16 WEST ENGLEWOOD | Unverified | - | - |
| 20-20-410-029-0000 | 6828 S CARPENTER ST | Owned by City - | RS-3 | 16 ENGLEWOOD | Unverified | - | - |
| 20-18-222-019-0000 | 5749 S PAULINA ST | Owned by City - | RS-3 | 16 WEST ENGLEWOOD | Partially Verified | - | - |
| 20-17-119-040-0000 20-08-317-010-0000 | 5738 S LOOMIS BLVD 5425 S JUSTINE ST | Owned by City - | RS-3 RS-3 | 16 WEST ENGLEWOOD 16 NEW CITY | Unverified Unverified | - | - |
| 20-20-101-014-0000 | 6329 S JUSTINE ST | Owned by City - Owned by City - | RS-3 | 16 WEST ENGLEWOOD | Unverified | | - |
| 20-20-202-037-0000 | 6354 S CARPENTER ST | Owned by City - | RS-3 | 16 ENGLEWOOD | Unverified | - | |
| 20-07-417-047-0000 | 5354 S WOLCOTT AVE | Owned by City - | RS-3 | 16 NEW CITY | Unverified | - | _ |
| 20-17-114-027-0000 | 5604 S ELIZABETH ST | Owned by City - | RS-3 | 16 WEST ENGLEWOOD | Partially Verified | _ | _ |
| 20-17-418-020-0000 | 6141 S ABERDEEN ST | Owned by City - | RS-3 | 16 ENGLEWOOD | Unverified | - | - |
| 20-17-312-032-0000 | 6034 S ADA ST | Owned by City - | RS-3 | 16 WEST ENGLEWOOD | Unverified | - | - |
| 20-07-305-010-0000 | 5158 S HOYNE AVE | Owned by City - | RS-3 | 16 NEW CITY | Unverified | - | - |
| 20-07-417-022-0000 | 5353 S WINCHESTER AVE | Owned by City - | RS-3 | 16 NEW CITY | Unverified | - | - |
| 20-17-321-038-0000 | 6130 S THROOP ST | Owned by City - | RS-3 | 16 WEST ENGLEWOOD | Unverified | - | - |
| 20-08-300-027-0000 | 5116 S JUSTINE ST | Owned by City - | RS-3 | 16 NEW CITY | Unverified | - | - |
| 20-20-309-024-0000 | 6812 S LAFLIN ST | Owned by City - | RS-3 | 16 WEST ENGLEWOOD | Partially Verified | - | - |
| 20-18-416-002-0000 | 6105 S DAMEN AVE | Owned by City - | RS-3 | 16 WEST ENGLEWOOD | Unverified | - | - |
| 20-20-217-015-0000 | 6535 S MAY ST | Owned by City - | RS-3 | 16 ENGLEWOOD | Unverified | - | - |
| 20-17-210-042-0000 | 1040 W 57TH ST | Owned by City - | RS-3 | 16 ENGLEWOOD | Unverified | - | - |
| 20-17-114-020-0000 20-20-315-015-0000 | 5649 S THROOP ST 6837 S RACINE AVE | Owned by City - Owned by City - | RS-3 B1-1 | 16 WEST ENGLEWOOD 16 ENGLEWOOD | Unverified Partially Verified | - | - |
| 20-17-127-003-0000 | 5805 S BISHOP ST | Owned by City - | RS-3 | 16 WEST ENGLEWOOD | Unverified | - | - |
| 20-17-108-029-0000 | 5618 S JUSTINE ST | Owned by City - | RS-3 | 16 WEST ENGLEWOOD | Unverified | - | _ |
| 20-17-302-001-0000 | 5901 S LAFLIN ST | Owned by City - | C1-1 | 16 WEST ENGLEWOOD | Unverified | _ | _ |
| 20-17-418-041-0000 | 6150 S CARPENTER ST | Owned by City - | RS-3 | 16 ENGLEWOOD | Unverified | - | - |
| 20-20-101-002-0000 | 1517 W 63RD ST | Owned by City - | B3-2 | 16 WEST ENGLEWOOD | Unverified | - | - |
| 20-07-308-076-0000 | 2022 W 52ND PL | Owned by City - | RS-3 | 16 NEW CITY | Unverified | - | - |
| 20-08-317-015-0000 | 5437 S JUSTINE ST | Owned by City - | RS-3 | 16 NEW CITY | Unverified | - | - |
| 20-20-402-014-0000 | 6735 S ABERDEEN ST | Owned by City - | RS-3 | 16 ENGLEWOOD | Unverified | - | - |
| 20-17-424-031-0000 | 6242 S MAY ST | Owned by City - | RS-3 | 16 ENGLEWOOD | Partially Verified | - | - |
| 20-17-118-003-0000 | 5707 S LAFLIN ST | Owned by City - | RS-3 | 16 WEST ENGLEWOOD | Unverified | - | - |
| 20-17-426-026-0000 | 6220 S CARPENTER ST | Owned by City - | RS-3 | 16 ENGLEWOOD | Partially Verified | - | - |
| 20-17-102-019-0000 20-17-202-010-0000 | 5539 S LAFLIN ST 5523 S ABERDEEN ST | Owned by City - Owned by City - | RS-3 RS-3 | 16 WEST ENGLEWOOD 16 ENGLEWOOD | Partially Verified Unverified | - | - |
| 20-17-202-010-0000 | 6800 S CARPENTER ST | Owned by City - Owned by City - | RS-3 | 16 ENGLEWOOD | Partially Verified | - | - |
| 20-17-124-030-0000 | 1542 W 59TH ST | Owned by City - | M1-1 | 16 WEST ENGLEWOOD | Unverified | - | _ |
| 20-07-401-035-0000 | 5128 S WOLCOTT AVE | Owned by City - | RS-3 | 16 NEW CITY | Unverified | _ | _ |
| 20-20-101-038-0000 | 6342 S LAFLIN ST | Owned by City - | RS-3 | 16 WEST ENGLEWOOD | Unverified | - | - |
| 20-17-302-002-0000 | 1445 W 59TH ST | Owned by City - | C1-1 | 16 WEST ENGLEWOOD | Unverified | = | - |
| 20-17-425-031-0000 | 6240 S ABERDEEN ST | Owned by City - | RS-3 | 16 ENGLEWOOD | Partially Verified | - | - |
| 20-07-402-026-0000 | 5155 S WOLCOTT AVE | Owned by City - | RS-3 | 16 NEW CITY | Unverified | - | - |
| 20-20-104-003-0000 | 1337 W 63RD ST | Owned by City - | PD 911 | 16 WEST ENGLEWOOD | Unverified | - | - |
| 20-17-118-006-0000 | 5715 S LAFLIN ST | Owned by City - | RS-3 | 16 WEST ENGLEWOOD | Unverified | - | - |
| 20-18-214-001-0000 | 5601 S PAULINA ST | Owned by City - | RS-3 | 16 WEST ENGLEWOOD | Unverified | - | - |
| 20-08-312-024-0000 | 5308 S JUSTINE ST | Owned by City - | RS-3 | 16 NEW CITY | Unverified | - | - |
| 20-17-220-001-0000 | 5701 S MORGAN ST | Owned by City - Owned by City - | RS-3 | 16 ENGLEWOOD | Partially Verified | - | - |
| 20-17-126-006-0000 20-20-113-033-0000 | 5813 S LAFLIN ST 6524 S LAFLIN ST | | RS-3 RS-3 | 16 WEST ENGLEWOOD 16 WEST ENGLEWOOD | Unverified Unverified | - | - |
| 20-20-113-033-0000 | 6713 S RACINE AVE | Owned by City - Owned by City - | R3-3 B3-1 | 16 ENGLEWOOD | Partially Verified | - | - |
| 20-17-400-042-0000 | 5948 S MAY ST | Owned by City - | RS-3 | 16 ENGLEWOOD | Unverified | _ | _ |
| 20-17-401-043-0000 | 5948 S ABERDEEN ST | Owned by City - | RS-3 | 16 ENGLEWOOD | Unverified | - | - |
| 20-20-211-023-0000 | 6500 S MAY ST | Owned by City - | RS-3 | 16 ENGLEWOOD | Unverified | - | - |
| 20-17-107-030-0000 | 5544 S RACINE AVE | Owned by City - | B1-1 | 16 WEST ENGLEWOOD | Partially Verified | - | - |
| 25-18-421-038-0000 | 1141 W 63RD ST | Owned by City - | C1-2 | 16 ENGLEWOOD | Partially Verified | - | - |
| 20-17-409-007-0000 | 6019 S MAY ST | Owned by City - | RS-3 | 16 ENGLEWOOD | Unverified | - | - |
| 20-18-408-047-0000 | 6058 S WINCHESTER AVE | Owned by City - | RS-3 | 16 WEST ENGLEWOOD | Unverified | Ē | - |
| 20-07-417-036-0000 | 5328 S WOLCOTT AVE | Owned by City - | RS-3 | 16 NEW CITY | Unverified | - | - |
| 20-18-431-002-0000 | 6205 S MARSHFIELD AVE | Owned by City - | RS-3 | 16 WEST ENGLEWOOD | Partially Verified | = | - |
| 20-20-110-012-0000 | 6431 S LAFLIN ST | Owned by City - | RS-3 RS-3 | 16 WEST ENGLEWOOD | Unverified | - | - |
| 20-17-408-044-0000 20-17-125-017-0000 | 1144 W 61ST ST 5808 S LAFLIN ST | Owned by City - Owned by City - | RS-3 RS-3 | 16 ENGLEWOOD 16 WEST ENGLEWOOD | Unverified Unverified | - | - |
| 20-17-125-017-0000 | 6000 S MORGAN ST | Owned by City - | RS-3 | 16 ENGLEWOOD | Unverified | - | |
| 20-17-411-024-0000 | 6645 S WESTERN AVE | Owned by City - | B1-2 | 16 CHICAGO LAWN | Unverified | - | |
| 20-07-410-030-0000 | 5220 S HONORE ST | Owned by City - | RS-3 | 16 NEW CITY | Unverified | - | - |
| 20-18-431-009-0000 | 6225 S MARSHFIELD AVE | Owned by City - | RS-3 | 16 WEST ENGLEWOOD | Unverified | - | - |
| | | | | | | | |
| | | | | | | | |

| 20.07.422.044.0000 | | | | | | | |
|-------------------------------------------------------------------------------------------------------------------------------------------------------------------------------------------------------------------------------------------------------------------------------------------------------------------------------------------------------------------------------------------------------------------------------------------------------------------------------------------------------------------------------------------------------------------------------------------------------------------------------------------------------------------------------------------------------------------------------------------------------------------------------------------------------------------------------------------------------------------|-------------------------------------------------------------------------------------------------------------------------------------------------------------------------------------------------------------------------------------------------------------------------------------------------------------------------------------------------------------------------------------------------------------------------------------------------------------------------------------------------------------------------------------------------------------------------------------------------------------------------------------------------------------------------------------------------------------------------------------------------------------------------------------|---------------------------------------------------------------------------------------------------------------------------------------------------------------------------------------------------------------------------------------------------------------------------------------------------------------------------------------------------------------------------------------------------------------------------------------------------------------------------------------------------------------------------------------------------------------------------------------------------------------------------------------------------------------------------------------------------------------------------------------------------------------------------------------------------------------------------------------------|--------------------------------------------------------------|--------------------------------------------------------------------------------------------------------------------------------------------------------------------------------------------------------------------------------------------------------------------------------------------------------------------------------------------------------------------------------------------------------------------------------------------------------------------------------------------------------------------------------------------------------------------------------------------------------------------------------------------------------------------------------------------------------------------------------------------------------------------------------------------------------------------------------------------------------------------------------------------------------------------------------------------------------------------------------------------------------------------------------------------------------------------------------------------------------------------------------------------------------------------------------------------------------------------------------------------------------------------------------------------------------------------------------------------------------------------------------------------------------------------------------------------------------------------------------------------------------------------------------------------------------------------------------------------------------------------------------------------------------------------------------------------------------------------------------------------------------------------------------------------------------------------------------------------------------------------------------------------------------------------------------------------------------------------------------------------------------------------------------------------------------------------------------------------------------------------------------|---------------------------------------------------------------------------------------------------------------------------------------------------------------------------------------------------------------------------------------------------------------------------------------------------------------------------------------------------------------------------------------------------------------------------------------------------------------------------------------------------------------------------------------------------------------------------------------------------------------------------------------------------|----------------------------|-----------------------|
| 20-07-423-011-0000 | 5327 S MARSHFIELD AVE | Owned by City - | RS-3 | 16 NEW CITY | Unverified | - | - |
| 20-17-225-031-0000 | 1100 W 59TH ST | Owned by City - | RS-3 | 16 ENGLEWOOD | Partially Verified | - | - |
| 20-17-313-003-0000 | 6039 S ADA ST | Owned by City - | RS-3 | 16 WEST ENGLEWOOD | Unverified | - | - |
| 20-19-313-012-0000 | 6829 S BELL AVE | Owned by City - | M1-1 | 16 CHICAGO LAWN | Unverified | - | - |
| 20-07-415-010-0000 | 5227 S MARSHFIELD AVE | Owned by City - | RS-3 | 16 NEW CITY | Unverified | - | - |
| 20-07-409-001-0000 | 5201 S WINCHESTER AVE | Owned by City - | RS-3 | 16 NEW CITY | Unverified | - | - |
| 20-18-431-017-0000 20-07-409-008-0000 | 6245 S MARSHFIELD AVE | Owned by City - | RS-3 | 16 WEST ENGLEWOOD 16 NEW CITY | Unverified Unverified | - | - |
| 20-17-401-035-0000 | 5219 S WINCHESTER AVE 5926 S ABERDEEN ST | Owned by City - Owned by City - | RS-3 RS-3 | 16 ENGLEWOOD | Partially Verified | - | - |
| 20-17-401-033-0000 | 5650 S LOOMIS BLVD | Owned by City - | RS-3 | 16 WEST ENGLEWOOD | Unverified | - | - |
| 20-20-210-044-0000 | 6457 S ABERDEEN ST | Owned by City - | RS-3 | 16 ENGLEWOOD | Unverified | _ | _ |
| 20-19-112-030-0000 | 6418 S HOYNE AVE | Owned by City - | RS-3 | 16 WEST ENGLEWOOD | Partially Verified | - | - |
| 20-18-215-032-0000 | 5628 S ASHLAND AVE | Owned by City - | B3-2 | 16 WEST ENGLEWOOD | Unverified | - | - |
| 20-07-403-013-0000 | 5119 S HONORE ST | Owned by City - | RS-3 | 16 NEW CITY | Unverified | - | - |
| 20-07-418-027-0000 | 5308 S HONORE ST | Owned by City - | RS-3 | 16 NEW CITY | Unverified | - | - |
| 20-07-425-037-0000 | 5444 S WOLCOTT AVE | Owned by City - | RT-4 | 16 NEW CITY | Partially Verified | - | - |
| 20-08-300-029-0000 20-20-309-008-0000 | 5120 S JUSTINE ST 6819 S JUSTINE ST | Owned by City - Owned by City - | RS-3 RS-3 | 16 NEW CITY 16 WEST ENGLEWOOD | Unverified Unverified | - | - |
| 20-17-401-045-0000 | 5952 S ABERDEEN ST | Owned by City - | RS-3 | 16 ENGLEWOOD | Unverified | - | _ |
| 20-17-224-020-0000 | 5840 S MAY ST | Owned by City - | M1-1 | 16 ENGLEWOOD | Unverified | - | - |
| 20-08-308-038-0000 | 5248 S JUSTINE ST | Owned by City - | RS-3 | 16 NEW CITY | Unverified | - | - |
| 20-19-313-018-0000 | 2210 W 69TH ST | Owned by City - | M1-1 | 16 CHICAGO LAWN | Unverified | - | - |
| 20-17-227-020-0000 | 5814 S MORGAN ST | Owned by City - | RS-3 | 16 ENGLEWOOD | Unverified | - | - |
| 20-17-418-022-0000 | 6147 S ABERDEEN ST | Owned by City - | RS-3 | 16 ENGLEWOOD | Partially Verified | - | - |
| 20-19-313-008-0000 20-17-210-014-0000 | 6819 S BELL AVE 5635 S ABERDEEN ST | Owned by City - | M1-1 RS-3 | 16 CHICAGO LAWN 16 ENGLEWOOD | Unverified Unverified | - | - |
| 20-17-229-032-0000 | 906 W 59TH ST | Owned by City - Owned by City - | B3-1 | 16 ENGLEWOOD | Unverified | - | - |
| 20-17-403-016-0000 | 5933 S CARPENTER ST | Owned by City - | RS-3 | 16 ENGLEWOOD | Unverified | _ | _ |
| 20-20-211-010-0000 | 6422 S CARPENTER ST | Owned by City - | RS-3 | 16 ENGLEWOOD | Partially Verified | - | - |
| 20-17-224-031-0000 | 5807 S RACINE AVE | Owned by City - | M1-1 | 16 ENGLEWOOD | Unverified | - | - |
| 20-20-317-017-0000 | 6935 S JUSTINE ST | Owned by City - | RS-3 | 16 WEST ENGLEWOOD | Unverified | - | - |
| 20-20-217-007-0000 | 6517 S MAY ST | Owned by City - | RS-3 | 16 ENGLEWOOD | Unverified | - | - |
| 20-18-214-030-0000 | 5616 S MARSHFIELD AVE | Owned by City - | RS-3 | 16 WEST ENGLEWOOD | Unverified | - | - |
| 20-17-109-027-0000 | 5610 S LAFLIN ST | Owned by City - | RS-3 | 16 WEST ENGLEWOOD | Partially Verified | - | - |
| 20-07-400-028-0000 20-19-106-022-0000 | 5126 S WINCHESTER AVE 6343 S HOYNE AVE | Owned by City - Owned by City - | RS-3 RS-3 | 16 NEW CITY 16 WEST ENGLEWOOD | Unverified Partially Verified | - | - |
| 20-07-431-019-0000 | 1624 W GARFIELD BLVD | Owned by City - | B3-2 | 16 NEW CITY | Unverified | - | - |
| 20-07-408-050-0000 | 5259 S DAMEN AVE | Owned by City - | RS-3 | 16 NEW CITY | Unverified | _ | _ |
| 20-07-323-001-0000 | 5401 S SEELEY AVE | Owned by City - | RS-3 | 16 NEW CITY | Unverified | - | - |
| 20-20-202-014-0000 | 6333 S ABERDEEN ST | Owned by City - | RS-3 | 16 ENGLEWOOD | Unverified | - | - |
| 20-17-418-004-0000 | 1049 W 61ST ST | Owned by City - | RS-3 | 16 ENGLEWOOD | Partially Verified | - | - |
| 20-20-115-005-0000 | 6509 S BISHOP ST | Owned by City - | RS-3 | 16 WEST ENGLEWOOD | Unverified | - | - |
| 20-17-101-024-0000 | 5526 S LAFLIN ST | Owned by City - | RS-3 | 16 WEST ENGLEWOOD | Partially Verified | - | - |
| 20-07-409-025-0000 20-19-114-016-0000 | 5202 S WOLCOTT AVE 6443 S SEELEY AVE | Owned by City - Owned by City - | RS-3 RS-3 | 16 NEW CITY 16 WEST ENGLEWOOD | Unverified Unverified | - | - |
| 20-17-211-019-0000 | 1024 W 57TH ST | Owned by City - | RS-3 | 16 ENGLEWOOD | Partially Verified | - | - |
| 20-20-301-012-0000 | 6719 S JUSTINE ST | Owned by City - | RS-3 | 16 WEST ENGLEWOOD | Unverified | - | _ |
| 20-17-312-043-0000 | 1338 W 61ST ST | Owned by City - | RS-3 | 16 WEST ENGLEWOOD | Unverified | - | - |
| 20-20-100-039-0000 | 6306 S JUSTINE ST | Owned by City - | B3-2 | 16 WEST ENGLEWOOD | Partially Verified | - | - |
| 20-20-317-024-0000 | 6953 S JUSTINE ST | Owned by City - | RS-3 | 16 WEST ENGLEWOOD | Unverified | - | - |
| 20-20-210-022-0000 | 6402 S CARPENTER ST | Owned by City - | RS-3 | 16 ENGLEWOOD | Unverified | - | - |
| 20-17-424-013-0000 20-20-301-002-0000 | 6245 S RACINE AVE 1519 W MARQUETTE RD | Owned by City - Owned by City - | C1-1 RS-3 | 16 ENGLEWOOD 16 WEST ENGLEWOOD | Unverified Partially Verified | - | - |
| 20-20-301-002-0000 | 6802 S JUSTINE ST | Owned by City - | RS-3 | 16 WEST ENGLEWOOD | Unverified | - | - |
| 20-17-109-028-0000 | 5612 S LAFLIN ST | Owned by City - | RS-3 | 16 WEST ENGLEWOOD | Unverified | _ | _ |
| 20-17-100-014-0000 | 5516 S JUSTINE ST | Owned by City - | RS-3 | 16 WEST ENGLEWOOD | Partially Verified | - | - |
| 20-07-407-027-0000 | 5120 S ASHLAND AVE | Owned by City - | B3-2 | 16 NEW CITY | Unverified | - | - |
| 20-17-230-026-0000 | 856 W 59TH ST | Owned by City - | C1-1 | 16 ENGLEWOOD | Unverified | - | - |
| 20-17-224-025-0000 | 1148 W 59TH ST | Owned by City - | C1-1 | 16 ENGLEWOOD | Partially Verified | - | - |
| 20-17-301-009-0000 20-08-301-012-0000 | 1505 W 59TH ST | Owned by City - | B3-1 | 16 WEST ENGLEWOOD | Unverified | - | - |
| 20-08-301-012-0000 | 5117 S JUSTINE ST 5524 S BISHOP ST | Owned by City - Owned by City - | RS-3 RS-3 | 16 NEW CITY 16 WEST ENGLEWOOD | Unverified Unverified | - | - |
| 20-17-200-005-0000 | 1145 W GARFIELD BLVD | Owned by City - | B3-2 | 16 ENGLEWOOD | Unverified | - | _ |
| 20-07-306-023-0000 | 5140 S DAMEN AVE | Owned by City - | B3-1 | 16 NEW CITY | Unverified | - | - |
| 20-07-409-047-0000 | 5258 S WOLCOTT AVE | Owned by City - | RS-3 | 16 NEW CITY | Unverified | - | - |
| 20-20-110-027-0000 | 6410 S BISHOP ST | Owned by City - | RS-3 | 16 WEST ENGLEWOOD | Unverified | - | - |
| 20-20-303-011-0000 | 6717 S BISHOP ST | Owned by City - | RS-3 | 16 WEST ENGLEWOOD | Partially Verified | - | - |
| 20-19-313-014-0000 | 6833 S BELL AVE | Owned by City - | M1-1 | 16 CHICAGO LAWN | Unverified | | |
| 20-17-217-028-0000 | | | | AC ENCLEWOOD | University and | - | - |
| 20-07-410-002-0000 | 5702 S ABERDEEN ST | Owned by City - | RS-3 | 16 ENGLEWOOD | Unverified | - - | - |
| 20-07-410-002-0000 20-20-217-032-0000 | 5203 S WOLCOTT AVE | Owned by City - | RS-3 | 16 NEW CITY | Unverified | - - - | - |
| 20-07-410-002-0000 20-20-217-032-0000 20-20-201-035-0000 | | | | | | - | - |
| 20-20-217-032-0000 | 5203 S WOLCOTT AVE 6520 S ABERDEEN ST 6338 S ABERDEEN ST 6528 S ABERDEEN ST | Owned by City - Owned by City - | RS-3 RS-3 | 16 NEW CITY 16 ENGLEWOOD | Unverified Unverified | - - - - | |
| 20-20-217-032-0000 20-20-201-035-0000 20-20-217-035-0000 20-20-108-034-0000 | 5203 S WOLCOTT AVE 6520 S ABERDEEN ST 6338 S ABERDEEN ST 6528 S ABERDEEN ST 6428 S JUSTINE ST | Owned by City - | RS-3 RS-3 RS-3 RS-3 | 16 NEW CITY 16 ENGLEWOOD 16 ENGLEWOOD 16 ENGLEWOOD 16 WEST ENGLEWOOD | Unverified Unverified Unverified Unverified Unverified | - - - - - - | |
| 20-20-217-032-0000 20-20-201-035-0000 20-20-217-035-0000 20-20-108-034-0000 20-17-110-017-0000 | 5203 S WOLCOTT AVE 6520 S ABERDEEN ST 6338 S ABERDEEN ST 6528 S ABERDEEN ST 6428 S JUSTINE ST 5641 S LAFLIN ST | Owned by City - | RS-3 RS-3 RS-3 RS-3 RS-3 | 16 NEW CITY 16 ENGLEWOOD 16 ENGLEWOOD 16 ENGLEWOOD 16 WEST ENGLEWOOD 16 WEST ENGLEWOOD | Unverified Unverified Unverified Unverified Unverified Unverified | | |
| 20-20-217-032-0000 20-20-201-035-0000 20-20-217-035-0000 20-20-108-034-0000 20-17-110-017-0000 20-08-317-013-0000 | 5203 S WOLCOTT AVE 6520 S ABERDEEN ST 6338 S ABERDEEN ST 6528 S ABERDEEN ST 6428 S JUSTINE ST 5641 S LAFLIN ST 5431 S JUSTINE ST | Owned by City - | RS-3 RS-3 RS-3 RS-3 RS-3 RS-3 | 16 NEW CITY 16 ENGLEWOOD 16 ENGLEWOOD 16 ENGLEWOOD 16 WEST ENGLEWOOD 16 WEST ENGLEWOOD 16 WEST ENGLEWOOD | Unverified Unverified Unverified Unverified Unverified Unverified Unverified Unverified | | |
| 20-20-217-032-0000 20-20-201-035-0000 20-20-217-035-0000 20-20-108-034-0000 20-17-110-017-0000 20-08-317-013-0000 20-17-117-005-0000 | 5203 S WOLCOTT AVE 6520 S ABERDEEN ST 6338 S ABERDEEN ST 6528 S ABERDEEN ST 6428 S JUSTINE ST 5641 S LAFLIN ST 5431 S JUSTINE ST 5713 S JUSTINE ST | Owned by City - | RS-3 RS-3 RS-3 RS-3 RS-3 RS-3 RS-3 | 16 NEW CITY 16 ENGLEWOOD 16 ENGLEWOOD 16 ENGLEWOOD 16 WEST ENGLEWOOD 16 WEST ENGLEWOOD 16 NEW CITY 16 WEST ENGLEWOOD | Unverified Unverified Unverified Unverified Unverified Unverified Unverified Unverified | | |
| 20-20-217-032-0000 20-20-201-035-0000 20-20-217-035-0000 20-20-108-034-0000 20-17-110-017-0000 20-08-317-013-0000 20-17-117-005-0000 20-18-431-006-0000 | 5203 S WOLCOTT AVE 6520 S ABERDEEN ST 6338 S ABERDEEN ST 6528 S ABERDEEN ST 6428 S JUSTINE ST 5641 S LAFLIN ST 5431 S JUSTINE ST 5713 S JUSTINE ST 6217 S MARSHFIELD AVE | Owned by City | RS-3 RS-3 RS-3 RS-3 RS-3 RS-3 RS-3 RS-3 | 16 NEW CITY 16 ENGLEWOOD 16 ENGLEWOOD 16 ENGLEWOOD 16 WEST ENGLEWOOD 16 WEST ENGLEWOOD 16 NEW CITY 16 WEST ENGLEWOOD 16 THE CITY 16 WEST ENGLEWOOD | Unverified | | |
| 20-20-217-032-0000 20-20-201-035-0000 20-20-127-035-0000 20-20-108-034-0000 20-17-110-017-0000 20-08-317-013-0000 20-17-417-005-0000 20-18-431-006-0000 20-18-431-006-0000 | 5203 S WOLCOTT AVE 6520 S ABERDEEN ST 6338 S ABERDEEN ST 6528 S ABERDEEN ST 6428 S JUSTINE ST 5641 S LAFLIN ST 5431 S JUSTINE ST 5713 S JUSTINE ST | Owned by City | RS-3 RS-3 RS-3 RS-3 RS-3 RS-3 RS-3 | 16 NEW CITY 16 ENGLEWOOD 16 ENGLEWOOD 16 ENGLEWOOD 16 WEST ENGLEWOOD 16 WEST ENGLEWOOD 16 NEW CITY 16 WEST ENGLEWOOD 16 WEST ENGLEWOOD 16 WEST ENGLEWOOD 16 ENGLEWOOD | Unverified Unverified Unverified Unverified Unverified Unverified Unverified Unverified | | - |
| 20-20-217-032-0000 20-20-201-035-0000 20-20-217-035-0000 20-20-108-034-0000 20-17-110-017-0000 20-08-317-013-0000 20-17-117-005-0000 20-18-431-006-0000 | 5203 S WOLCOTT AVE 6520 S ABERDEEN ST 6338 S ABERDEEN ST 6528 S ABERDEEN ST 6428 S JUSTINE ST 5641 S LAFLIN ST 5431 S JUSTINE ST 5713 S JUSTINE ST 6217 S MARSHFIELD AVE 6038 S MAY ST | Owned by City | RS-3 RS-3 RS-3 RS-3 RS-3 RS-3 RS-3 RS-3 | 16 NEW CITY 16 ENGLEWOOD 16 ENGLEWOOD 16 ENGLEWOOD 16 WEST ENGLEWOOD 16 WEST ENGLEWOOD 16 NEW CITY 16 WEST ENGLEWOOD 16 THE CITY 16 WEST ENGLEWOOD | Unverified Partially Verified | | - |
| 20-20-217-032-0000 20-20-201-035-0000 20-20-127-035-0000 20-20-117-035-0000 20-17-110-017-0000 20-08-317-013-0000 20-17-117-005-0000 20-18-431-006-0000 20-18-498-035-0000 20-19-106-026-0000 20-17-316-041-0000 20-17-316-041-0000 20-17-316-047-0000 | 5203 S WOLCOTT AVE 6520 S ABERDEEN ST 6338 S ABERDEEN ST 6528 S ABERDEEN ST 6428 S JUSTINE ST 5641 S LAFLIN ST 5431 S JUSTINE ST 5713 S JUSTINE ST 6217 S MARSHFIELD AVE 6038 S MAY ST 6353 S HOYNE AVE | Owned by City | RS-3 RS-3 RS-3 RS-3 RS-3 RS-3 RS-3 RS-3 | 16 NEW CITY 16 ENGLEWOOD 16 ENGLEWOOD 16 ENGLEWOOD 16 WEST ENGLEWOOD 16 WEST ENGLEWOOD 16 NEW CITY 16 WEST ENGLEWOOD 16 WEST ENGLEWOOD 16 ENGLEWOOD 16 ENGLEWOOD 16 WEST ENGLEWOOD 16 WEST ENGLEWOOD 16 WEST ENGLEWOOD 16 ENGLEWOOD | Unverified Unverified Unverified Unverified Unverified Unverified Unverified Unverified Unverified Partially Verified Partially Verified Partially Verified Partially Verified | | - |
| 20-20-217-032-0000 20-20-201-035-0000 20-20-17-035-0000 20-20-17-035-0000 20-17-110-017-0000 20-18-317-013-0000 20-17-117-005-0000 20-18-431-006-0000 20-18-431-006-0000 20-17-316-041-0000 20-17-316-041-0000 20-17-316-027-0000 20-19-313-019-0000 | 5203 S WOLCOTT AVE 6520 S ABERDEEN ST 6338 S ABERDEEN ST 6528 S ABERDEEN ST 6428 S JUSTINE ST 5641 S LAFLIN ST 5431 S JUSTINE ST 5713 S JUSTINE ST 6217 S MARSHIELD AVE 6038 S MAY ST 6353 S HOYNE AVE 1542 W 62ND ST 6118 S MAY ST 2208 W 69TH ST | Owned by City | RS-3 RS-3 RS-3 RS-3 RS-3 RS-3 RS-3 RS-3 | 16 NEW CITY 16 ENGLEWOOD 16 ENGLEWOOD 16 WEST ENGLEWOOD 16 CHICAGO LAWN | Unverified Unverified Unverified Unverified Unverified Unverified Unverified Unverified Unverified Partially Verified Partially Verified Partially Verified Unverified Unverified Unverified Unverified Unverified Unverified | | - |
| 20-20-217-032-0000 20-20-201-035-0000 20-20-17-035-0000 20-20-17-035-0000 20-17-110-017-0000 20-18-317-013-0000 20-17-117-005-0000 20-18-431-006-0000 20-17-408-035-0000 20-17-316-041-0000 20-17-416-027-0000 20-17-416-027-0000 20-17-312-005-0000 | 5203 S WOLCOTT AVE 6520 S ABERDEEN ST 6338 S ABERDEEN ST 6528 S ABERDEEN ST 6428 S JUSTINE ST 5641 S LAFLIN ST 5431 S JUSTINE ST 5731 S JUSTINE ST 6217 S MARSHFIELD AVE 6038 S MAY ST 6353 S HOYNE AVE 1542 W 62ND ST 6118 S MAY ST 52208 W 69TH ST 5224 S DAMEN AVE | Owned by City | RS-3 RS-3 RS-3 RS-3 RS-3 RS-3 RS-3 RS-3 | 16 NEW CITY 16 ENGLEWOOD 16 ENGLEWOOD 16 ENGLEWOOD 16 WEST ENGLEWOOD 16 WEST ENGLEWOOD 16 NEW CITY 16 WEST ENGLEWOOD 16 ENGLEWOOD 16 ENGLEWOOD 16 ENGLEWOOD 16 WEST ENGLEWOOD 16 WEST ENGLEWOOD 16 WEST ENGLEWOOD 16 ENGLEWOOD 16 ENGLEWOOD 16 ENGLEWOOD 16 ENGLEWOOD 16 ENGLEWOOD 16 CHICAGO LAWN 16 NEW CITY | Unverified Unverified Unverified Unverified Unverified Unverified Unverified Unverified Unverified Partially Verified Partially Verified Partially Verified Partially Verified Unverified Unverified Unverified Unverified Unverified Unverified | | - - - - - |
| 20-20-217-032-0000 20-20-1035-0000 20-20-127-035-0000 20-20-117-035-0000 20-17-110-017-0000 20-18-317-013-0000 20-17-117-005-0000 20-18-431-006-0000 20-18-431-006-0000 20-18-408-035-0000 20-19-106-026-0000 20-17-316-041-0000 20-17-316-041-0000 20-17-316-041-0000 20-17-316-041-0000 20-17-316-041-0000 20-17-312-005-0000 20-07-312-005-00000 20-07-312-005-00000 | 5203 S WOLCOTT AVE 6520 S ABERDEEN ST 6528 S ABERDEEN ST 6528 S ABERDEEN ST 6528 S ABERDEEN ST 6542 S LAFLIN ST 5431 S JUSTINE ST 5713 S JUSTINE ST 6713 S JUSTINE ST 6217 S MARSHFIELD AVE 6038 S MAY ST 6335 S HOYNE AVE 1542 W 620N ST 6118 S MAY ST 2208 W 69TH ST 2234 S DAMEN AVE 5346 S HONORE ST | Owned by City | RS-3 RS-3 RS-3 RS-3 RS-3 RS-3 RS-3 RS-3 | 16 NEW CITY 16 ENGLEWOOD 16 ENGLEWOOD 16 ENGLEWOOD 16 WEST ENGLEWOOD 16 WEST ENGLEWOOD 16 NEW CITY 16 WEST ENGLEWOOD 16 WEST ENGLEWOOD 16 WEST ENGLEWOOD 16 WEST ENGLEWOOD 16 ENGLEWOOD 16 WEST ENGLEWOOD 16 WEST ENGLEWOOD 16 NEW CITY | Unverified Unverified Unverified Unverified Unverified Unverified Unverified Unverified Unverified Partially Verified Partially Verified Partially Verified Unverified Unverified Unverified Unverified Unverified Unverified | | - |
| 20-20-217-032-0000 20-20-201-035-0000 20-20-17-035-0000 20-20-17-035-0000 20-17-110-017-0000 20-18-431-013-0000 20-17-117-005-0000 20-18-431-006-0000 20-17-408-035-0000 20-19-106-026-0000 20-17-316-041-0000 20-17-316-041-0000 20-17-316-041-0000 20-17-316-041-0000 20-17-318-041-0000 20-17-318-041-0000 20-17-318-041-0000 20-17-318-041-0000 20-07-418-041-0000 | 5203 S WOLCOTT AVE 6520 S ABERDEEN ST 6528 S ABERDEEN ST 6528 S ABERDEEN ST 6428 S JUSTINE ST 5641 S LAFLIN ST 5431 S JUSTINE ST 5713 S JUSTINE ST 6713 S JUSTINE ST 6321 S MARSHFIELD AVE 6038 S MAY ST 6353 S HOYNE AVE 1542 W 62ND ST 6118 S MAY ST 2208 W 69TH ST 5234 S DAMEN AVE 5346 S HONORE ST 5353 S WOLCOTT AVE | Owned by City | RS-3 RS-3 RS-3 RS-3 RS-3 RS-3 RS-3 RS-3 | 16 NEW CITY 16 ENGLEWOOD 16 ENGLEWOOD 16 ENGLEWOOD 16 WEST ENGLEWOOD 16 ENGLEWOOD 17 ENGLEWOOD 18 ENGLEWOOD 19 ENGLEWOOD 19 ENGLEWOOD 19 ENGLEWOOD 10 ENGLEWOOD 11 ENGLEWOOD 11 ENGLEWOOD 12 ENGLEWOOD 13 ENGLEWOOD 14 ENGLEWOOD 15 ENGLEWOOD 16 ENGLEWOOD 17 ENGLEWOOD 18 ENGLEWOOD 19 ENGLEWOOD 19 ENGLEWOOD 19 ENGLEWOOD 10 ENGLEWOOD 10 ENGLEWOOD 11 ENGLEWOOD 12 ENGLEWOOD 13 ENGLEWOOD 16 EN | Unverified Partially Verified Partially Verified Partially Verified Unverified Unverified Unverified Unverified Unverified Unverified Unverified Unverified | | - - - - - |
| 20-20-217-032-0000 20-20-1035-0000 20-20-127-035-0000 20-20-117-035-0000 20-17-110-017-0000 20-18-317-013-0000 20-17-117-005-0000 20-18-431-006-0000 20-18-431-006-0000 20-18-408-035-0000 20-19-106-026-0000 20-17-316-041-0000 20-17-316-041-0000 20-17-316-041-0000 20-17-316-041-0000 20-17-316-041-0000 20-17-312-005-0000 20-07-312-005-00000 20-07-312-005-00000 | 5203 S WOLCOTT AVE 6520 S ABERDEEN ST 6528 S ABERDEEN ST 6528 S ABERDEEN ST 6528 S ABERDEEN ST 6542 S LAFLIN ST 5431 S JUSTINE ST 5713 S JUSTINE ST 6713 S JUSTINE ST 6217 S MARSHFIELD AVE 6038 S MAY ST 6335 S HOYNE AVE 1542 W 620N ST 6118 S MAY ST 2208 W 69TH ST 2234 S DAMEN AVE 5346 S HONORE ST | Owned by City | RS-3 RS-3 RS-3 RS-3 RS-3 RS-3 RS-3 RS-3 | 16 NEW CITY 16 ENGLEWOOD 16 ENGLEWOOD 16 ENGLEWOOD 16 WEST ENGLEWOOD 16 WEST ENGLEWOOD 16 NEW CITY 16 WEST ENGLEWOOD 16 WEST ENGLEWOOD 16 WEST ENGLEWOOD 16 WEST ENGLEWOOD 16 ENGLEWOOD 16 WEST ENGLEWOOD 16 WEST ENGLEWOOD 16 NEW CITY | Unverified Unverified Unverified Unverified Unverified Unverified Unverified Unverified Unverified Partially Verified Partially Verified Partially Verified Unverified Unverified Unverified Unverified Unverified Unverified | | - - - - - |
| 20-20-217-032-0000 20-20-201-035-0000 20-20-17-035-0000 20-20-17-035-0000 20-18-034-0000 20-17-110-017-0000 20-18-431-006-0000 20-17-110-0000 20-17-106-026-0000 20-17-316-041-0000 20-17-416-027-0000 20-17-316-041-0000 20-17-316-041-0000 20-17-316-041-0000 20-17-316-041-0000 20-17-316-041-0000 20-17-316-041-0000 20-17-316-041-0000 20-17-316-041-0000 20-17-316-041-0000 | 5203 S WOLCOTT AVE 6520 S ABERDEEN ST 6328 S ABERDEEN ST 6528 S ABERDEEN ST 6528 S ABERDEEN ST 6428 S JUSTINE ST 5641 S LAFLIN ST 5431 S JUSTINE ST 5713 S JUSTINE ST 6217 S MARSHFIELD AVE 6038 S MAY ST 6353 S HOYNE AVE 1542 W 62ND ST 6118 S MAY ST 52208 W 69TH ST 5224 S DAMEN AVE 5346 S HONORE ST 5353 S WOLCOTT AVE 5541 S ASHAND AVE | Owned by City | RS-3 RS-3 RS-3 RS-3 RS-3 RS-3 RS-3 RS-3 | 16 NEW CITY 16 ENGLEWOOD 16 ENGLEWOOD 16 ENGLEWOOD 16 WEST ENGLEWOOD 16 WEST ENGLEWOOD 16 NEW CITY 16 WEST ENGLEWOOD 16 ENGLEWOOD 16 ENGLEWOOD 16 WEST ENGLEWOOD 16 WEST ENGLEWOOD 16 WEST ENGLEWOOD 16 NEW CITY 16 NEW CITY 16 NEW CITY 16 NEW CITY 16 WEST ENGLEWOOD | Unverified Unverified Unverified Unverified Unverified Unverified Unverified Unverified Unverified Partially Verified Partially Verified Partially Verified Partially Verified Unverified | | - - - - - |
| 20-20-217-032-0000 20-20-201-035-0000 20-20-127-035-0000 20-20-117-035-0000 20-13-110-017-0000 20-13-110-017-0000 20-13-131-006-0000 20-17-408-035-0000 20-19-106-026-0000 20-17-316-041-0000 20-17-316-041-0000 20-17-316-041-0000 20-17-316-041-0000 20-07-312-005-0000 20-07-312-005-0000 20-07-312-005-0000 20-07-313-019-0000 20-07-313-019-0000 20-07-313-019-0000 20-07-318-019-0000 20-17-100-012-0000 20-17-100-012-0000 20-19-100-012-0000 20-19-100-012-0000 | 5203 S WOLCOTT AVE 6520 S ABERDEEN ST 6328 S ABERDEEN ST 6528 S ABERDEEN ST 6428 S JUSTINE ST 5641 S LAFLIN ST 5431 S JUSTINE ST 5713 S JUSTINE ST 67217 S MARSHFIELD AVE 6038 S MAY ST 6353 S HOYNE AVE 1542 W 62ND ST 6118 S MAY ST 5228 W 62TH ST 5234 S DAMEN AVE 5346 S HONORE ST 5353 S WOLCOTT AVE 5730 S RACINE AVE 6745 S PAULINA ST 6518 S HOYNE AVE | Owned by City | RS-3 RS-3 RS-3 RS-3 RS-3 RS-3 RS-3 RS-3 | 16 NEW CITY 16 ENGLEWOOD 16 ENGLEWOOD 16 ENGLEWOOD 16 WEST ENGLEWOOD 16 WEST ENGLEWOOD 16 NEW CITY 16 WEST ENGLEWOOD 16 ENGLEWOOD 16 ENGLEWOOD 16 WEST ENGLEWOOD 16 WEST ENGLEWOOD 16 WEST ENGLEWOOD 16 CHICAGO LAWN 16 NEW CITY 16 NEW CITY 16 NEW CITY 16 NEW CITY 16 WEST ENGLEWOOD | Unverified Unverified Unverified Unverified Unverified Unverified Unverified Unverified Unverified Partially Verified Partially Verified Partially Verified Unverified | | - - - - - |
| 20-20-217-032-0000 20-20-201-035-0000 20-20-127-035-0000 20-20-117-035-0000 20-13-110-017-0000 20-13-110-017-0000 20-13-13-10-13-0000 20-13-431-006-0000 20-13-431-006-0000 20-13-16-026-0000 20-17-316-041-0000 20-17-316-041-0000 20-17-316-041-0000 20-17-312-005-0000 20-07-418-042-0000 20-07-418-042-0000 20-17-123-037-0000 20-17-120-030-0000 20-17-123-037-0000 20-19-19-0000 20-19-10000 20-19-100000 20-19-100000 20-19-100000 20-19-1000000000000000000000000000000000 | 5203 S WOLCOTT AVE 6520 S ABERDEEN ST 6528 S ABERDEEN ST 6528 S ABERDEEN ST 6528 S ABERDEEN ST 6542 S LAFLIN ST 5431 S JUSTINE ST 5713 S JUSTINE ST 6217 S MARSHFIELD AVE 6038 S MAY ST 6335 S HOYNE AVE 1542 W 6270 S T 6118 S MAY ST 2208 W 6971 S T 2208 W 6971 S T 2334 S DAMEN AVE 5346 S HONORE ST 5333 S WOLCOTT AVE 5541 S ASHLAND AVE 5730 S RACINE AVE 6745 S PAULINA ST 6518 S HOYNE AVE 6745 S PAULINA ST 6518 S HOYNE AVE | Owned by City | RS-3 RS-3 RS-3 RS-3 RS-3 RS-3 RS-3 RS-3 | 16 NEW CITY 16 ENGLEWOOD 16 ENGLEWOOD 16 ENGLEWOOD 16 WEST ENGLEWOOD 16 WEST ENGLEWOOD 16 WEST ENGLEWOOD 16 NEW CITY 16 WEST ENGLEWOOD 16 WEST ENGLEWOOD 16 ENGLEWOOD 16 ENGLEWOOD 16 WEST ENGLEWOOD 16 CHICAGO LAWN 16 NEW CITY 16 NEW CITY 16 NEW CITY 16 NEW CITY 16 WEST ENGLEWOOD | Unverified Partially Verified Partially Verified Partially Verified Unverified | | - - - - - |
| 20-20-217-032-0000 20-20-201-035-0000 20-20-17-035-0000 20-20-108-034-0000 20-17-110-017-0000 20-18-431-006-0000 20-18-431-006-0000 20-18-431-006-0000 20-19-106-026-0000 20-19-313-019-0000 20-19-313-019-0000 20-07-418-021-0000 20-07-418-021-0000 20-17-100-012-0000 20-19-313-019-0000 20-19-313-019-0000 20-19-313-019-0000 20-19-313-019-0000 20-19-313-019-0000 20-19-313-019-0000 20-19-313-019-0000 20-19-313-019-0000 20-19-313-019-0000 20-19-313-019-0000 20-19-313-019-0000 20-19-313-019-0000 20-19-313-019-0000 20-19-313-019-0000 20-19-313-019-0000 20-19-313-019-0000 | 5203 S WOLCOTT AVE 6520 S ABERDEEN ST 6528 S ABERDEEN ST 6528 S ABERDEEN ST 6428 S JUSTINE ST 56413 S LAFLIN ST 54313 S JUSTINE ST 5713 S JUSTINE ST 67217 S MARSHFIELD AVE 6038 S MAY ST 6325 S HOVNE AVE 1542 W 62ND ST 6118 S MAY ST 52208 W 69TH ST 5234 S DAMEN AVE 5346 S HONORE ST 5353 S HOVICOTT AVE 55413 S SHLAND AVE 5730 S RACINE AVE 6745 S PAULINA ST 6518 S HOVNE AVE 6745 S PAULINA ST 6518 S HOVNE AVE 6745 S CAPENTER ST 6534 S ABERDEEN ST | Owned by City | RS-3 RS-3 RS-3 RS-3 RS-3 RS-3 RS-3 RS-3 | 16 NEW CITY 16 ENGLEWOOD 16 ENGLEWOOD 16 ENGLEWOOD 16 WEST ENGLEWOOD 16 WEST ENGLEWOOD 16 NEW CITY 16 WEST ENGLEWOOD 16 NEW CITY 16 WEST ENGLEWOOD 16 ENGLEWOOD 16 ENGLEWOOD 16 ENGLEWOOD 16 WEST ENGLEWOOD 16 WEST ENGLEWOOD 16 CHICAGO LAWN 16 NEW CITY 16 WEST ENGLEWOOD 16 ENGLEWOOD 16 ENGLEWOOD 16 ENGLEWOOD | Unverified Partially Verified Partially Verified Partially Verified Partially Verified Unverified | | - - - - - |
| 20-2-217-032-0000 20-20-201-035-0000 20-20-127-035-0000 20-20-18-034-0000 20-17-110-017-0000 20-18-317-013-0000 20-17-110-0000 20-18-311-013-0000 20-18-311-013-0000 20-18-311-016-0000 20-18-313-019-0000 20-18-313-019-0000 20-18-313-019-0000 20-07-312-005-0000 20-07-312-005-0000 20-07-312-005-0000 20-18-042-0000 20-18-042-0000 20-18-042-0000 20-18-042-0000 20-18-040-0000 20-18-040-0000 20-18-040-0000 20-18-040-0000 20-18-040-0000 20-18-040-0000 20-18-040-0000 20-18-040-0000 20-18-040-0000 20-18-040-0000 20-18-040-0000 20-18-040-0000 20-18-040-0000 20-18-040-0000 20-18-040-0000 20-18-040-0000 20-18-040-0000 20-18-040-0000 | 5203 S WOLCOTT AVE 6520 S ABERDEEN ST 6328 S ABERDEEN ST 6528 S ABERDEEN ST 6428 S JUSTINE ST 5641 S LAFLIN ST 5431 S JUSTINE ST 5713 S JUSTINE ST 67217 S MARSHFIELD AVE 6038 S MAY ST 6353 S HOYNE AVE 1542 W 62ND ST 6118 S MAY ST 52208 W 69TH ST 5234 S DAMEN AVE 5346 S HONORE ST 5353 S WOLCOTT AVE 5541 S ASHLAND AVE 5730 S RACINE AVE 6745 S PAULINA ST 6518 S HOYNE AVE 6215 S CARPENTER ST 6534 S ABERDEEN ST 6534 S ABERDEEN ST 6536 S ABERDEEN ST 6536 S ABERDEEN ST | Owned by City | RS-3 RS-3 RS-3 RS-3 RS-3 RS-3 RS-3 RS-3 | 16 NEW CITY 16 ENGLEWOOD 16 ENGLEWOOD 16 ENGLEWOOD 16 WEST ENGLEWOOD 16 WEST ENGLEWOOD 16 NEW CITY 16 WEST ENGLEWOOD 16 ENGLEWOOD 16 ENGLEWOOD 16 WEST ENGLEWOOD 16 WEST ENGLEWOOD 16 ENGLEWOOD 16 CHICAGO LAWN 16 NEW CITY 16 NEW CITY 16 NEW CITY 16 NEW CITY 16 WEST ENGLEWOOD 16 ENGLEWOOD | Unverified Partially Verified Partially Verified Partially Verified Unverified | | - - - - - |
| 20-20-217-032-0000 20-20-201-035-0000 20-20-127-035-0000 20-20-137-035-0000 20-20-138-034-0000 20-17-110-017-0000 20-18-317-013-0000 20-18-317-013-0000 20-18-31-016-0000 20-18-316-0010 20-17-316-041-0000 20-17-316-041-0000 20-17-316-041-0000 20-17-316-041-0000 20-07-312-005-0000 20-07-418-042-0000 20-07-418-042-0000 20-17-100-012-0000 20-17-100-012-0000 20-17-127-036-0000 20-17-127-036-0000 20-17-328-035-0000 20-17-328-035-0000 20-17-328-035-0000 20-20-01-0000 | 5203 S WOLCOTT AVE 6520 S ABERDEEN ST 6528 S ABERDEEN ST 6528 S ABERDEEN ST 6528 S ABERDEEN ST 6528 S JUSTINE ST 5641 S LAFLIN ST 5431 S JUSTINE ST 5713 S JUSTINE ST 6217 S MARSHFIELD AVE 6038 S MAY ST 6335 S HOYNE AVE 1542 W 620N ST 6118 S MAY ST 2208 W 69TH ST 2208 W 69TH ST 2334 S DAMEN AVE 5346 S HONORE ST 5333 S WOLCOTT AVE 5541 S ASHLAND AVE 5730 S RACINE AVE 6745 S PAULINA ST 6518 S HOYNE AVE 6215 S CARPENTER ST 6534 S ABERDEEN ST 6534 S ABERDEEN ST 6536 S LOOMIS BLVD 6727 S MAY ST | Owned by City | RS-3 RS-3 RS-3 RS-3 RS-3 RS-3 RS-3 RS-3 | 16 NEW CITY 16 ENGLEWOOD 16 ENGLEWOOD 16 ENGLEWOOD 16 WEST ENGLEWOOD 16 WEST ENGLEWOOD 16 WEST ENGLEWOOD 16 NEW CITY 16 WEST ENGLEWOOD 16 WEST ENGLEWOOD 16 WEST ENGLEWOOD 16 ENGLEWOOD 16 WEST ENGLEWOOD 16 ENGLEWOOD 16 ENGLEWOOD 16 ENGLEWOOD 16 NEW CITY 16 NEW CITY 16 NEW CITY 16 NEW CITY 16 WEST ENGLEWOOD 16 ENGLEWOOD 16 ENGLEWOOD 16 ENGLEWOOD 16 WEST ENGLEWOOD | Unverified Partially Verified Partially Verified Partially Verified Partially Verified Unverified | | - - - - - |
| 20-2-217-032-0000 20-20-201-035-0000 20-20-127-035-0000 20-20-18-034-0000 20-17-110-017-0000 20-18-317-013-0000 20-17-110-0000 20-18-311-013-0000 20-18-311-013-0000 20-18-311-016-0000 20-18-313-019-0000 20-18-313-019-0000 20-18-313-019-0000 20-07-312-005-0000 20-07-312-005-0000 20-07-312-005-0000 20-18-042-0000 20-18-042-0000 20-18-042-0000 20-18-042-0000 20-18-040-0000 20-18-040-0000 20-18-040-0000 20-18-040-0000 20-18-040-0000 20-18-040-0000 20-18-040-0000 20-18-040-0000 20-18-040-0000 20-18-040-0000 20-18-040-0000 20-18-040-0000 20-18-040-0000 20-18-040-0000 20-18-040-0000 20-18-040-0000 20-18-040-0000 20-18-040-0000 | 5203 S WOLCOTT AVE 6520 S ABERDEEN ST 6328 S ABERDEEN ST 6528 S ABERDEEN ST 6428 S JUSTINE ST 5641 S LAFLIN ST 5431 S JUSTINE ST 5713 S JUSTINE ST 67217 S MARSHFIELD AVE 6038 S MAY ST 6353 S HOYNE AVE 1542 W 62ND ST 6118 S MAY ST 52208 W 69TH ST 5234 S DAMEN AVE 5346 S HONORE ST 5353 S WOLCOTT AVE 5541 S ASHLAND AVE 5730 S RACINE AVE 6745 S PAULINA ST 6518 S HOYNE AVE 6215 S CARPENTER ST 6534 S ABERDEEN ST 6534 S ABERDEEN ST 6536 S ABERDEEN ST 6536 S ABERDEEN ST | Owned by City | RS-3 RS-3 RS-3 RS-3 RS-3 RS-3 RS-3 RS-3 | 16 NEW CITY 16 ENGLEWOOD 16 ENGLEWOOD 16 ENGLEWOOD 16 WEST ENGLEWOOD 16 WEST ENGLEWOOD 16 NEW CITY 16 WEST ENGLEWOOD 16 ENGLEWOOD 16 ENGLEWOOD 16 WEST ENGLEWOOD 16 WEST ENGLEWOOD 16 ENGLEWOOD 16 CHICAGO LAWN 16 NEW CITY 16 NEW CITY 16 NEW CITY 16 NEW CITY 16 WEST ENGLEWOOD 16 ENGLEWOOD | Unverified Partially Verified Partially Verified Partially Verified Unverified | | - - - - - |
| 20-20-217-032-0000 20-20-201-035-0000 20-20-17-035-0000 20-20-108-034-0000 20-17-110-017-0000 20-18-431-006-0000 20-18-431-006-0000 20-18-431-006-0000 20-19-106-026-0000 20-19-313-019-0000 20-19-313-019-0000 20-07-418-021-0000 20-07-418-021-0000 20-19-313-019-0000 20-19-313-019-0000 20-07-418-021-0000 20-19-313-019-0000 20-19-313-019-0000 20-17-100-012-0000 20-17-107-010-0000 20-17-128-0000 20-17-328-0000 20-17-328-0000 20-17-328-035-0000 20-20-401-012-0000 20-19-10000 20-19-100000 20-19-100000 20-19-1000000000000000000000000000000000 | 5203 S WOLCOTT AVE 6520 S ABERDEEN ST 6528 S ABERDEEN ST 6528 S ABERDEEN ST 6428 S JUSTINE ST 5641 S LAFLIN ST 5431 S JUSTINE ST 5731 S JUSTINE ST 67217 S MARSHFIELD AVE 6038 S MAY ST 6325 S HOYNE AVE 1542 W 62ND ST 6118 S MAY ST 52208 W 69TH ST 5234 S DAMEN AVE 5346 S HONORE ST 5335 S HOYLCOTT AVE 5541 S ASHLAND AVE 5730 S RACINE AVE 6745 S PAULINA ST 6518 S HOYNE AVE 6215 S CARPENTER ST 6534 S ABERDEEN ST 6250 S LOOMIS BLVD 6727 S MAY ST | Owned by City | RS-3 RS-3 RS-3 RS-3 RS-3 RS-3 RS-3 RS-3 | 16 NEW CITY 16 ENGLEWOOD 16 ENGLEWOOD 16 ENGLEWOOD 16 WEST ENGLEWOOD 16 WEST ENGLEWOOD 16 NEW CITY 16 WEST ENGLEWOOD 16 WEST ENGLEWOOD 16 ENGLEWOOD 16 ENGLEWOOD 16 WEST ENGLEWOOD 16 CHICAGO LAWN 16 NEW CITY 16 WEST ENGLEWOOD 16 WEST ENGLEWOOD 16 WEST ENGLEWOOD 16 WEST ENGLEWOOD 16 WEST ENGLEWOOD | Unverified Partially Verified Partially Verified Partially Verified Unverified | | - - - - - |
| 20-2-217-032-0000 20-20-217-035-0000 20-20-127-035-0000 20-20-17-035-0000 20-17-110-017-0000 20-18-0317-013-0000 20-17-110-017-0000 20-18-017-018-0000 20-18-018-018-0000 20-18-018-018-0000 20-18-018-018-0000 20-18-018-018-018-0000 20-18-018-018-018-0000 20-18-018-018-018-0000 20-18-018-018-018-0000 20-07-018-018-018-018-018-018-018-018-018-018 | 5203 S WOLCOTT AVE 6520 S ABERDEEN ST 6528 S ABERDEEN ST 6528 S ABERDEEN ST 6428 S JUSTINE ST 5641 S LAFLIN ST 5431 S JUSTINE ST 5731 S JUSTINE ST 67217 S MARSHFIELD AVE 6038 S MAY ST 6323 S HOYNE AVE 1542 W 62ND ST 6118 S MAY ST 52208 W 69TH ST 5234 S DAMEN AVE 5346 S HONORE ST 5353 S WOLCOTT AVE 5541 S ASHLAND AVE 5730 S RACINE AVE 6745 S PAULINA ST 6518 S HOYNE AVE 6215 S CARPENTER ST 6526 S LOOMIS BLVD 6727 S MAY ST 6613 HAMILTON AVE 5745 S THROOP ST 66337 S CARPENTER ST 66337 S CARPENTER ST 5634 S ABERDEEN ST 6625 S THROOP ST 66337 S CARPENTER ST 56335 S CARPENTER ST 56335 S CARPENTER ST 56337 S CARPENTER ST | Owned by City | RS-3 RS-3 RS-3 RS-3 RS-3 RS-3 RS-3 RS-3 | 16 NEW CITY 16 ENGLEWOOD 16 ENGLEWOOD 16 ENGLEWOOD 16 WEST ENGLEWOOD 16 WEST ENGLEWOOD 16 WEST ENGLEWOOD 16 NEW CITY 16 WEST ENGLEWOOD 16 ENGLEWOOD 16 ENGLEWOOD 16 ENGLEWOOD 16 WEST ENGLEWOOD 16 ENGLEWOOD 16 ENGLEWOOD 16 ENGLEWOOD 16 WEST ENGLEWOOD 16 MEST ENGLEWOOD 16 ENGLEWOOD 16 ENGLEWOOD 16 ENGLEWOOD 16 ENGLEWOOD 16 ENGLEWOOD 16 ENGLEWOOD | Unverified Partially Verified Partially Verified Partially Verified Partially Verified Unverified | | - - - - - |
| 20-2-217-032-0000 20-20-217-035-0000 20-20-127-035-0000 20-20-17-035-0000 20-17-110-017-0000 20-18-0317-013-0000 20-17-110-017-0000 20-18-017-018-0000 20-18-018-018-0000 20-18-018-018-0000 20-18-018-018-0000 20-18-018-018-018-0000 20-18-018-018-018-0000 20-18-018-018-018-0000 20-18-018-018-018-0000 20-07-018-018-018-018-018-018-018-018-018-018 | 5203 S WOLCOTT AVE 6520 S ABERDEEN ST 6338 S ABERDEEN ST 6528 S ABERDEEN ST 6528 S ABERDEEN ST 6428 S JUSTINE ST 5641 S LAFLIN ST 5431 S JUSTINE ST 5713 S JUSTINE ST 6217 S MARSHFIELD AVE 6038 S MAY ST 6353 S HOYNE AVE 1542 W 62ND ST 6118 S MAY ST 2208 W 69TH ST 5234 S DAMEN AVE 5346 S HONORE ST 5353 S WOLCOTT AVE 5541 S ASHLAND AVE 5730 S RACINE AVE 67745 S PAULINA ST 6518 S HOYNE AVE 6215 S CARPENTER ST 6534 S ABERDEEN ST 6250 S LOOMIS BLVD 6727 S MAY ST 6641 S HAMILTON AVE 5745 S THROOP ST 6337 S CARPENTER ST 6534 S HONORE ST 6337 S CARPENTER ST 6534 S ABERDEEN ST 6250 S LOOMIS BLVD 6727 S MAY ST 6641 S HAMILTON AVE 5745 S THROOP ST 6337 S CARPENTER ST 5224 S WINCHESTER AVE 5224 S WOLCOTT AVE | Owned by City | RS-3 RS-3 RS-3 RS-3 RS-3 RS-3 RS-3 RS-3 | 16 NEW CITY 16 ENGLEWOOD 16 ENGLEWOOD 16 ENGLEWOOD 16 WEST ENGLEWOOD 16 WEST ENGLEWOOD 16 NEW CITY 16 WEST ENGLEWOOD 16 NEW CITY 16 WEST ENGLEWOOD 16 ENGLEWOOD 16 ENGLEWOOD 16 WEST ENGLEWOOD 16 ENGLEWOOD 16 CHICAGO LAWN 16 NEW CITY 16 WEST ENGLEWOOD 16 ENGLEWOOD 16 ENGLEWOOD 16 ENGLEWOOD 16 WEST ENGLEWOOD 16 ENGLEWOOD 16 ENGLEWOOD 16 NEW CITY 16 NEW CITY | Unverified Partially Verified Partially Verified Partially Verified Partially Verified Unverified | | - - - - - |
| 20-20-217-032-0000 20-20-201-035-0000 20-20-10-305-0000 20-20-108-034-0000 20-17-110-017-0000 20-18-317-013-0000 20-17-110-017-0000 20-18-317-013-0000 20-18-31-006-0000 20-18-316-006-0000 20-17-316-041-0000 20-17-316-041-0000 20-17-316-041-0000 20-17-316-041-0000 20-17-312-005-0000 20-07-312-005-0000 20-07-312-005-0000 20-17-100-012-0000 20-17-100-012-0000 20-17-100-012-0000 20-17-120-017-0000 20-17-120-017-0000 20-17-120-017-0000 20-17-120-017-0000 20-17-120-017-0000 20-17-120-017-0000 20-17-122-017-0000 20-17-122-017-0000 20-17-122-017-0000 20-17-122-017-0000 20-17-122-017-0000 20-17-122-017-0000 20-17-122-017-0000 20-17-122-017-0000 20-17-122-017-0000 20-17-122-017-0000 20-17-122-017-0000 20-17-122-017-0000 20-17-122-017-0000 20-17-122-017-0000 20-17-409-018-0000 20-07-409-018-0000 20-07-409-034-0000 20-18-207-029-0000 | 5203 S WOLCOTT AVE 6520 S ABERDEEN ST 6528 S ABERDEEN ST 6528 S ABERDEEN ST 6528 S ABERDEEN ST 6428 S JUSTINE ST 5641 S LAFLIN ST 5431 S JUSTINE ST 5731 S JUSTINE ST 6217 S MARSHFIELD AVE 6038 S MAY ST 6323 S HOVNE AVE 1542 W 62ND ST 6118 S MAY ST 5224 S DAMEN AVE 5345 S HONORE ST 5234 S DAMEN AVE 5345 S HONORE ST 5353 S WOLCOTT AVE 5541 S ASHLAND AVE 5740 S RACINE AVE 6745 S PAULINA ST 6518 S HOVNE AVE 6745 S TAROPENTER ST 6534 S ABERDEEN ST 6250 S LOOMIS BLVD 6727 S MAY ST 6641 S HAMILTON AVE 5745 S THROOP ST 6337 S CARPENTER ST 5233 S WINCHESTER AVE 5245 S WOLCOTT AVE 5545 S WOLCOTT AVE 5545 S WOLCOTT AVE | Owned by City | RS-3 RS-3 RS-3 RS-3 RS-3 RS-3 RS-3 RS-3 | 16 NEW CITY 16 ENGLEWOOD 16 ENGLEWOOD 16 ENGLEWOOD 16 WEST ENGLEWOOD 16 WEST ENGLEWOOD 16 WEST ENGLEWOOD 16 NEW CITY 16 WEST ENGLEWOOD 16 ENGLEWOOD 16 ENGLEWOOD 16 ENGLEWOOD 16 WEST ENGLEWOOD 16 WEST ENGLEWOOD 16 WEST ENGLEWOOD 16 ENGLEWOOD 16 CHICAGO LAWN 16 NEW CITY 16 NEW CITY 16 NEW CITY 16 WEST ENGLEWOOD 16 ENGLEWOOD 16 ENGLEWOOD 16 ENGLEWOOD 16 WEST ENGLEWOOD 16 NEST ENGLEWOOD 16 NEW CITY 16 WEST ENGLEWOOD | Unverified Partially Verified Partially Verified Partially Verified Unverified | | - - - - - |
| 20-2-217-032-0000 20-20-217-035-0000 20-20-127-035-0000 20-20-17-035-0000 20-17-110-017-0000 20-18-0317-013-0000 20-17-110-017-0000 20-18-017-018-0000 20-18-018-018-0000 20-18-018-018-0000 20-18-018-018-0000 20-18-018-018-018-0000 20-18-018-018-018-0000 20-18-018-018-018-0000 20-18-018-018-018-0000 20-07-018-018-018-018-018-018-018-018-018-018 | 5203 S WOLCOTT AVE 6520 S ABERDEEN ST 6338 S ABERDEEN ST 6528 S ABERDEEN ST 6528 S ABERDEEN ST 6428 S JUSTINE ST 5641 S LAFLIN ST 5431 S JUSTINE ST 5713 S JUSTINE ST 6217 S MARSHFIELD AVE 6038 S MAY ST 6353 S HOYNE AVE 1542 W 62ND ST 6118 S MAY ST 2208 W 69TH ST 5234 S DAMEN AVE 5346 S HONORE ST 5353 S WOLCOTT AVE 5541 S ASHLAND AVE 5730 S RACINE AVE 67745 S PAULINA ST 6518 S HOYNE AVE 6215 S CARPENTER ST 6534 S ABERDEEN ST 6250 S LOOMIS BLVD 6727 S MAY ST 6641 S HAMILTON AVE 5745 S THROOP ST 6337 S CARPENTER ST 6534 S HONORE ST 6337 S CARPENTER ST 6534 S ABERDEEN ST 6250 S LOOMIS BLVD 6727 S MAY ST 6641 S HAMILTON AVE 5745 S THROOP ST 6337 S CARPENTER ST 5224 S WINCHESTER AVE 5224 S WOLCOTT AVE | Owned by City | RS-3 RS-3 RS-3 RS-3 RS-3 RS-3 RS-3 RS-3 | 16 NEW CITY 16 ENGLEWOOD 16 ENGLEWOOD 16 ENGLEWOOD 16 WEST ENGLEWOOD 16 WEST ENGLEWOOD 16 NEW CITY 16 WEST ENGLEWOOD 16 NEW CITY 16 WEST ENGLEWOOD 16 ENGLEWOOD 16 ENGLEWOOD 16 WEST ENGLEWOOD 16 ENGLEWOOD 16 CHICAGO LAWN 16 NEW CITY 16 WEST ENGLEWOOD 16 ENGLEWOOD 16 ENGLEWOOD 16 ENGLEWOOD 16 WEST ENGLEWOOD 16 ENGLEWOOD 16 ENGLEWOOD 16 NEW CITY 16 NEW CITY | Unverified Partially Verified Partially Verified Partially Verified Partially Verified Unverified | | - - - - - |

| 20-17-129-006-0000 | 5815 S ADA ST | Owned by City - | RS-3 | 16 WEST ENGLEWOOD | Unverified | - |
|------------------------------------------|------------------------------------------|------------------------------------|----------------|------------------------------------------------|------------------------------------------|--------------|
| 20-07-417-011-0000 | 5327 S WINCHESTER AVE | Owned by City - | RS-3 | 16 NEW CITY | Unverified | - |
| 20-08-313-002-0000 | 5305 S JUSTINE ST | Owned by City - | B1-1 | 16 NEW CITY | Unverified | - |
| 20-17-402-009-0000 | 1039 W 59TH ST | Owned by City - | B3-1 | 16 ENGLEWOOD | Unverified | - |
| 20-17-105-013-0000 20-17-209-043-0000 | 5527 S ADA ST 5650 S ABERDEEN ST | Owned by City - Owned by City - | RS-3 RS-3 | 16 WEST ENGLEWOOD 16 ENGLEWOOD | Partially Verified Unverified | - |
| 20-17-324-010-0000 | 6159 S ELIZABETH ST | Owned by City - | RS-3 | 16 WEST ENGLEWOOD | Unverified | - |
| 20-17-123-042-0000 | 5752 S RACINE AVE | Owned by City - | B1-1 | 16 WEST ENGLEWOOD | Unverified | - |
| 20-17-326-002-0000 | 6203 S JUSTINE ST | Owned by City - | RS-3 | 16 WEST ENGLEWOOD | Unverified | |
| 20-17-423-067-0000 | 807 W 61ST ST | Owned by City - | B2-2 | 16 ENGLEWOOD | Unverified | - |
| 20-07-409-042-0000 | 5244 S WOLCOTT AVE | Owned by City - | RS-3 | 16 NEW CITY | Unverified | - |
| 20-20-224-019-0000 20-17-416-004-0000 | 6612 S MAY ST 6111 S RACINE AVE | Owned by City - Owned by City - | RS-3 RS-3 | 16 ENGLEWOOD 16 ENGLEWOOD | Unverified Partially Verified | - |
| 20-20-111-014-0000 | 6433 S BISHOP ST | Owned by City - | RS-3 | 16 WEST ENGLEWOOD | Unverified | |
| 20-20-201-012-0000 | 6323 S MAY ST | Owned by City - | RS-3 | 16 ENGLEWOOD | Unverified | - |
| 20-17-109-020-0000 | 5651 S JUSTINE ST | Owned by City - | RS-3 | 16 WEST ENGLEWOOD | Unverified | - |
| 20-17-416-029-0000 | 6124 S MAY ST | Owned by City - | RS-3 | 16 ENGLEWOOD | Partially Verified | - |
| 20-17-101-029-0000 | 5538 S LAFLIN ST | Owned by City - | RS-3 | 16 WEST ENGLEWOOD | Partially Verified | |
| 20-07-409-024-0000 | 5200 S WOLCOTT AVE | Owned by City - | RS-3 | 16 NEW CITY | Unverified | - |
| 20-07-414-006-0000 20-17-205-008-0000 | 5215 S PAULINA ST 5515 S SANGAMON ST | Owned by City - Owned by City - | RS-3 RT-4 | 16 NEW CITY 16 ENGLEWOOD | Unverified Partially Verified | - |
| 20-17-103-011-0000 | 5523 S BISHOP ST | Owned by City - | RS-3 | 16 WEST ENGLEWOOD | Unverified | |
| 20-07-409-032-0000 | 5220 S WOLCOTT AVE | Owned by City - | RS-3 | 16 NEW CITY | Unverified | - |
| 20-17-218-014-0000 | 5731 S ABERDEEN ST | Owned by City - | RS-3 | 16 ENGLEWOOD | Partially Verified | - |
| 20-19-313-011-0000 | 6827 S BELL AVE | Owned by City - | M1-1 | 16 CHICAGO LAWN | Unverified | - |
| 20-17-400-040-0000 | 5942 S MAY ST | Owned by City - | RS-3 | 16 ENGLEWOOD | Unverified | - |
| 20-20-200-010-0000 20-07-423-029-0000 | 6319 S RACINE AVE 5310 S ASHLAND AVE | Owned by City - Owned by City - | RT-4 C1-2 | 16 ENGLEWOOD 16 NEW CITY | Unverified Unverified | - |
| 20-07-423-030-0000 | 5312 S ASHLAND AVE | Owned by City - | C1-2 | 16 NEW CITY | Unverified | |
| 20-17-115-025-0000 | 5600 S RACINE AVE | Owned by City - | B1-1 | 16 WEST ENGLEWOOD | Unverified | _ |
| 20-17-419-036-0000 | 6138 S MORGAN ST | Owned by City - | RS-3 | 16 ENGLEWOOD | Unverified | - |
| 20-08-308-001-0000 | 5201 S ASHLAND AVE | Owned by City - | C1-2 | 16 NEW CITY | Unverified | |
| 20-17-114-030-0000 | 5612 S ELIZABETH ST | Owned by City - | RS-3 | 16 WEST ENGLEWOOD | Partially Verified | - |
| 20-07-409-030-0000 | 5216 S WOLCOTT AVE | Owned by City - | RS-3 | 16 NEW CITY | Unverified | - |
| 20-09-328-011-0000 20-07-425-017-0000 | 727 W 60TH PL 5441 S WINCHESTER AVE | Owned by City - Owned by City - | RS-3 RS-3 | 16 ENGLEWOOD 16 NEW CITY | Unverified Unverified | - |
| 20-17-418-044-0000 | 6158 S CARPENTER ST | Owned by City - | RS-3 | 16 ENGLEWOOD | Unverified | |
| 20-19-313-009-0000 | 6821 S BELL AVE | Owned by City - | M1-1 | 16 CHICAGO LAWN | Unverified | _ |
| 20-19-402-029-0000 | 6714 S HONORE ST | Owned by City - | RS-3 | 16 WEST ENGLEWOOD | Unverified | - |
| 20-20-115-003-0000 | 1415 W 65TH ST | Owned by City - | RS-3 | 16 WEST ENGLEWOOD | Unverified | - |
| 20-20-201-030-0000 | 6322 S ABERDEEN ST | Owned by City - | RS-3 | 16 ENGLEWOOD | Partially Verified | - |
| 20-07-411-024-0000 | 5206 S WOOD ST | Owned by City - | RS-3 | 16 NEW CITY | Unverified | - |
| 20-17-329-034-0000 20-17-403-043-0000 | 1348 W 63RD ST 5958 S MORGAN ST | Owned by City - Owned by City - | PD 911 RS-3 | 16 WEST ENGLEWOOD 16 ENGLEWOOD | Unverified | - |
| 20-17-218-012-0000 | 5727 S ABERDEEN ST | Owned by City - Owned by City - | RS-3 | 16 ENGLEWOOD | Partially Verified Partially Verified | |
| 20-17-225-021-0000 | 5840 S ABERDEEN ST | Owned by City - | M1-1 | 16 ENGLEWOOD | Unverified | - |
| 20-19-124-001-0000 | 6601 S CLAREMONT AVE | Owned by City - | RS-2 | 16 CHICAGO LAWN | Unverified | |
| 20-17-219-031-0000 | 5714 S MORGAN ST | Owned by City - | RS-3 | 16 ENGLEWOOD | Unverified | - |
| 20-07-430-035-0000 | 5438 S MARSHFIELD AVE | Owned by City - | RS-3 | 16 NEW CITY | Unverified | - |
| 20-17-318-033-0000 20-20-202-026-0000 | 1456 W 62ND ST 6326 S CARPENTER ST | Owned by City - Owned by City - | RS-3 RS-3 | 16 WEST ENGLEWOOD 16 ENGLEWOOD | Partially Verified Unverified | - |
| 20-17-126-033-0000 | 1436 W 59TH ST | Owned by City - | M1-1 | 16 WEST ENGLEWOOD | Unverified | |
| 20-20-400-012-0000 | 6727 S RACINE AVE | Owned by City - | RS-3 | 16 ENGLEWOOD | Unverified | - |
| 20-20-209-005-0000 | 6415 S MAY ST | Owned by City - | RS-3 | 16 ENGLEWOOD | Unverified | - |
| 20-18-431-004-0000 | 6209 S MARSHFIELD AVE | Owned by City - | RS-3 | 16 WEST ENGLEWOOD | Unverified | - |
| 20-17-317-051-0000 | 1502 W 62ND ST | Owned by City - | RS-3 | 16 WEST ENGLEWOOD | Partially Verified | |
| 20-07-418-028-0000 20-20-209-021-0000 | 5310 S HONORE ST 6459 S MAY ST | Owned by City - | RS-3 RS-3 | 16 NEW CITY 16 ENGLEWOOD | Unverified Unverified | - |
| 20-17-426-002-0000 | 6205 S ABERDEEN ST | Owned by City - Owned by City - | RS-3 | 16 ENGLEWOOD | Unverified | |
| 20-20-112-044-0000 | 6550 S JUSTINE ST | Owned by City - | RS-3 | 16 WEST ENGLEWOOD | Unverified | - |
| 20-07-415-031-0000 | 5224 S ASHLAND AVE | Owned by City - | C1-2 | 16 NEW CITY | Partially Verified | - |
| 20-17-227-034-0000 | 1014 W 59TH ST | Owned by City - | B3-1 | 16 ENGLEWOOD | Unverified | - |
| 20-07-424-034-0000 | 5448 S WINCHESTER AVE | Owned by City - | RT-4 | 16 NEW CITY | Partially Verified | - |
| 20-17-417-028-0000 20-17-122-004-0000 | 6128 S ABERDEEN ST 5711 S THROOP ST | Owned by City - Owned by City - | RS-3 RS-3 | 16 ENGLEWOOD 16 WEST ENGLEWOOD | Unverified Unverified | - |
| 20-17-122-004-0000 | 5723 S MAY ST | Owned by City - | RS-3 | 16 ENGLEWOOD | Partially Verified | |
| 20-29-430-031-0000 | 840 W 79TH ST | Owned by City - | B1-2 | 17 AUBURN GRESHAM | Unverified | _ |
| 20-33-100-025-0000 | 7922 S EMERALD AVE | Owned by City - | B1-2 | 17 AUBURN GRESHAM | Verified | 12/27/1978 - |
| 20-28-318-018-0000 | 7741 S FIELDING AVE | Owned by City - | RT-4 | 17 GREATER GRAND CROSSING | Unverified | - |
| 20-29-415-026-0000 | 7634 S HALSTED ST | Owned by City - | B1-2 | 17 AUBURN GRESHAM | Unverified | |
| 20-29-420-001-0000 20-29-423-026-0000 | 7701 S MORGAN ST 7728 S HALSTED ST | Owned by City - Owned by City - | RS-3 B3-1 | 17 AUBURN GRESHAM 17 AUBURN GRESHAM | Unverified Unverified | - |
| 20-29-423-026-0000 | 7720 S EGGLESTON AVE | Owned by City - | RT-4 | 17 GREATER GRAND CROSSING | Unverified | |
| 20-28-321-001-0000 | 7801 S HALSTED ST | Owned by City - | B1-3 | 17 AUBURN GRESHAM | Partially Verified | 6/18/2002 - |
| 20-28-321-002-0000 | 7805 S HALSTED ST | Owned by City - | B1-3 | 17 AUBURN GRESHAM | Verified | 1/7/1999 - |
| 20-32-103-008-0000 | 1401 W 79TH ST | Owned by City - | B1-2 | 17 AUBURN GRESHAM | Verified | 8/16/1999 - |
| 20-32-104-006-0000 | 1343 W 79TH ST | Owned by City - | B1-2 | 17 AUBURN GRESHAM | Verified | 5/13/1999 - |
| 20-32-105-001-0000 20-32-105-005-0000 | 1323 W 79TH ST 1301 W 79TH ST | Owned by City - Owned by City - | B1-2 B1-1 | 17 AUBURN GRESHAM 17 AUBURN GRESHAM | Unverified Unverified | - |
| 20-30-215-041-0000 | 7242 S ASHLAND AVE | Owned by City - | C2-2 | 17 WEST ENGLEWOOD | Unverified | |
| 20-28-314-018-0000 | 7708 S EMERALD AVE | Owned by City - | RS-3 | 17 AUBURN GRESHAM | Unverified | - |
| 20-28-407-006-0000 | 7631 S STEWART AVE | Owned by City - | RT-4 | 17 GREATER GRAND CROSSING | Unverified | |
| 20-32-202-001-0000 | 1059 W 79TH ST | Owned by City - | RM-6 | 17 AUBURN GRESHAM | Unverified | - |
| 20-20-315-028-0000 | 6820 S RACINE AVE | Owned by City - | B1-1 | 17 WEST ENGLEWOOD | Unverified | - |
| 20-20-325-039-0000 20-29-126-023-0000 | 1512 W 71ST ST 1452 W 74TH ST | Owned by City - Owned by City - | RS-3 RS-2 | 17 WEST ENGLEWOOD 17 WEST ENGLEWOOD | Partially Verified Verified | 10/20/1994 - |
| 20-19-417-019-0000 | 6951 S WINCHESTER AVE | Owned by City - | RS-3 | 17 WEST ENGLEWOOD | Verified | 8/10/1983 - |
| 20-29-423-025-0000 | 7754 S HALSTED ST | Owned by City - | B3-1 | 17 AUBURN GRESHAM | Verified | 7/31/1992 - |
| 20-29-304-017-0000 | 7657 S ASHLAND AVE | Owned by City - | B3-1 | 17 AUBURN GRESHAM | Verified | 1/15/2004 - |
| 20-19-424-036-0000 | 7026 S WINCHESTER AVE | Owned by City - | RS-3 | 17 WEST ENGLEWOOD | Verified | 3/25/1996 - |
| 20-28-318-009-0000 | 7717 S FIELDING AVE | Owned by City - | RT-4 | 17 GREATER GRAND CROSSING | Unverified | - |
| 20-28-318-013-0000 20-29-408-012-0000 | 7731 S FIELDING AVE 7637 S RACINE AVE | Owned by City - Owned by City - | RT-4 | 17 GREATER GRAND CROSSING 17 AUBURN GRESHAM | Unverified Unverified | - |
| 20-29-408-012-0000 | 7717 S NORMAL AVE | Owned by City - | B1-1 RT-4 | 17 GREATER GRAND CROSSING | Unverified | |
| 20-28-319-017-0000 | 7759 S NORMAL AVE | Owned by City - | RT-4 | 17 GREATER GRAND CROSSING | Unverified | - |
| 20-28-321-003-0000 | 7807 S HALSTED ST | Owned by City - | B1-3 | 17 AUBURN GRESHAM | Partially Verified | 3/26/2002 - |
| 20-32-202-002-0000 | 1057 W 79TH ST | Owned by City - | RM-6 | 17 AUBURN GRESHAM | Unverified | - |
| 20-31-203-025-0000 | 7914 S WOOD ST | Owned by City - | RT-4 | 17 AUBURN GRESHAM | Unverified | - |
| 20-20-310-048-0000 20-19-413-039-0000 | 6820 S BISHOP ST 1714 W 69TH ST | Owned by City - Owned by City - | RS-3 RS-3 | 17 WEST ENGLEWOOD 17 WEST ENGLEWOOD | Unverified Unverified | ÷ . |
| 20-19-413-039-0000 | 1714 W 691H ST 1801 W 69TH ST | Owned by City - | RS-3 | 17 WEST ENGLEWOOD 17 WEST ENGLEWOOD | Unverified | |
| | • | 9 - 9 | | | | |

| 20-19-422-032-0000 20-19-424-041-0000 20-29-321-031-0000 | | | | | | |
|-------------------------------------------------------------------------------------------------------------------------------------------------------------------------------------------------------------------------------------------------------------------------------------------------------------------------------------------------------------------------------------------------------------------------------------------------------------------------------------------------------------------------------------------------------------------------------------------------------------------------------------------------------------------------------------------------------------------------------------------------------------------------------------------------------------------------------------------------------------------------------------------------------------------------------------------------------------------------------------------------------------------------------------------------------------------------------------------------------------------------------------------------------------------------------------------------------------------------------------------------|--------------------------------------------------------------------------------------------------------------------------------------------------------------------------------------------------------------------------------------------------------------------------------------------------------------------------------------------------------------------------------------------------------------------------------------------------------------------------------------------------------------------------------------------------------------------------------------------------------------------------------------------------------------------------------------------------------------------------------------------------------------------------------------------------------------------------------------------------------------------------------------------------------------------------------------------------------------------------------------------------------------------------------------------------------------------------------------------------------------------------------------------------------------------------------------------------------------------------------------------------------------------------------------------------------------------------------------------------------------------------------------------------------------------------------------------------------------------------------------------------------------------------------------------------------------------------------------------------------------------------------------------------------------------------------------------------------------------------------------------------------------------------------------------------------------------------------------------------------------------------------------------------------------------------------------------------------------------------------------------------------------------------------------------------------------------------------------------------------------------------------|---------------------------------------------------------------------------------------------------------------------------------------------------------------------------------------------------------------------------------------------------------------------------------------------------------------------------------------------------------------------------------------------------------------------------------------------------------------------------------------------------------------------------------------------------------------------------------------------------------------------------------------------------------------------------------------------------------------------------------------------------------------------------------------------------------------------------------------------------------------------------------------------------------------------------------------------------------------------------------------------------------------------------------------------------------------------------------------------------------------------------------------------------------------------------------------------------------------------------------------------------------------------------------------------------------------------------|----------------------------------------------------------------------------------------------------------------------------------------------------------------------------------------------------------------------------------------------------------------------------------------------|--------------------------------------------------------------------------------------------------------------------------------------------------------------------------------------------------------------------------------------------------------------------------------------------------------------------------------------------------------------------------------------------------------------------------------------------------------------------------------------------------------------------------------------------------------------------------------------------------------------------------------------------------------------------------------------------------------------------------------------------------------------------------------------------------------------------------------------------------------------------------------------------------------------------------------------------------------------------------------------------------------------------------------------------------------------------------------------------------------------------------------------------------------------------------------------------------------------------------------------------------------------------------------------------------------------------------------------------------------------------------------------------------------------------------------------------------------------------------------------------------------------------------------------------------------------------------------------------------------------------------------------------------------------------------------------------------------------------------------------------------------------------------------------------------------------------------------------------------------------------------------------------------------------------------------------------------------------------------------------------------------------------------------------------------------------------------------------------------------------------------------|---------------------------------------------------------------------------------------------------------------------------------------------------------------------------------------------------------------------------------------------------------------------------------------------------------------------------------------------------------------------------------------------------------------------------------------------------------------------------------------------------------------------------------------------------------------------------------------------------------------------------------------------------------------------------------------------------------------------------------------------------------------------------------------------------------------------------------------------|------------------------------|
| 20-29-321-031-0000 | 6924 S MARSHFIELD AVE | Owned by City - | RS-3 | 17 WEST ENGLEWOOD | Unverified - | |
| | 7040 S WINCHESTER AVE | Owned by City - | RS-3 | 17 WEST ENGLEWOOD | Unverified - | |
| 20 20 224 022 0000 | 7840 S THROOP ST | Owned by City - | RS-3 | 17 AUBURN GRESHAM | Unverified - | |
| 20-30-224-032-0000 20-29-315-016-0000 | 1635 W 74TH ST 7749 S ADA ST | Owned by City - | M2-2 RS-3 | 17 WEST ENGLEWOOD 17 AUBURN GRESHAM | Verified Unverified | 4/1/2002 - |
| 20-29-313-016-0000 | 7411 S PEORIA ST | Owned by City - Owned by City - | RS-3 | 17 ENGLEWOOD | Verified | 1/13/1995 - |
| 20-28-318-003-0000 | 7705 S FIELDING AVE | Owned by City - | RT-4 | 17 GREATER GRAND CROSSING | Verified | 10/23/1979 - |
| 20-32-103-007-0000 | 1405 W 79TH ST | Owned by City - | B1-1 | 17 AUBURN GRESHAM | Verified | 8/16/1999 - |
| 20-19-327-021-0000 | 2009 W 69TH ST | Owned by City - | RS-3 | 17 WEST ENGLEWOOD | Verified | 10/22/2007 - |
| 20-28-321-010-0000 | 7829 S HALSTED ST | Owned by City - | B1-3 | 17 AUBURN GRESHAM | Partially Verified | ,, |
| 20-29-221-019-0000 | 7347 S SANGAMON ST | Owned by City - | RS-3 | 17 ENGLEWOOD | Unverified | _ |
| 20-33-100-031-0000 | 7934 S EMERALD AVE | Owned by City - | B1-2 | 17 AUBURN GRESHAM | Verified | 4/28/1994 - |
| 20-33-100-015-0000 | 7953 S HALSTED ST | Owned by City - | B1-1 | 17 AUBURN GRESHAM | Verified | 4/15/2005 - |
| 20-19-327-017-0000 | 2019 W 69TH ST | Owned by City - | RS-2 | 17 WEST ENGLEWOOD | Verified | 11/15/2010 - |
| 20-29-132-060-0000 | 7420 S RACINE AVE | Owned by City - | B1-1 | 17 WEST ENGLEWOOD | Unverified | |
| 20-28-319-026-0000 | 436 W WINNECONNA PKWY | Owned by City - | RT-4 | 17 GREATER GRAND CROSSING | Unverified - | |
| 20-32-105-003-0000 | 1311 W 79TH ST | Owned by City - | B1-2 | 17 AUBURN GRESHAM | Unverified - | |
| 20-28-321-012-0000 | 7839 S HALSTED ST | Owned by City - | B1-3 | 17 AUBURN GRESHAM | Unverified | |
| 20-33-104-005-0000 | 7910 S PARNELL AVE | Owned by City - | RS-3 | 17 CHATHAM | Unverified - | |
| 20-30-122-032-0000 | 7320 S DAMEN AVE | Owned by City - | RS-2 | 17 WEST ENGLEWOOD | Unverified - | |
| 20-20-307-029-0000 | 6758 S RACINE AVE | Owned by City - | RS-3 | 17 WEST ENGLEWOOD | Unverified | |
| 20-20-310-008-0000 | 6821 S LAFLIN ST | Owned by City - | RS-3 | 17 WEST ENGLEWOOD | Onvermed | |
| 20-19-410-040-0000 20-19-415-032-0000 | 1848 W 69TH ST 6824 S ASHLAND AVE | Owned by City - Owned by City - | RS-3 B3-2 | 17 WEST ENGLEWOOD 17 WEST ENGLEWOOD | Unverified - | - |
| 20-19-417-032-0000 | 6959 S WINCHESTER AVE | Owned by City - | RS-3 | 17 WEST ENGLEWOOD 17 WEST ENGLEWOOD | Unverified - | - |
| 20-19-417-022-0000 | 6921 S PAULINA ST | Owned by City - | RS-3 | 17 WEST ENGLEWOOD 17 WEST ENGLEWOOD | Unverified - | - |
| 20-19-422-031-0000 | 6922 S MARSHFIELD AVE | Owned by City - | RS-3 | 17 WEST ENGLEWOOD | Unverified | |
| 20-20-304-010-0000 | 6715 S LOOMIS BLVD | Owned by City - | RS-3 | 17 WEST ENGLEWOOD | Unverified | _ |
| 20-20-311-034-0000 | 6844 S LOOMIS BLVD | Owned by City - | RS-3 | 17 WEST ENGLEWOOD | Verified | 1/23/2006 - |
| 20-28-319-011-0000 | 7747 S NORMAL AVE | Owned by City - | RT-4 | 17 GREATER GRAND CROSSING | Verified | 7/7/1998 - |
| 20-20-307-006-0000 | 6741 S ELIZABETH ST | Owned by City - | RS-3 | 17 WEST ENGLEWOOD | Partially Verified | 9/9/2008 - |
| 20-20-315-029-0000 | 6822 S RACINE AVE | Owned by City - | B1-1 | 17 WEST ENGLEWOOD | Verified | 1/31/2006 - |
| 20-28-318-032-0000 | 7738 S NORMAL AVE | Owned by City - | RT-4 | 17 GREATER GRAND CROSSING | Unverified | |
| 20-28-319-014-0000 | 7755 S NORMAL AVE | Owned by City - | RT-4 | 17 GREATER GRAND CROSSING | Unverified | |
| 20-32-103-006-0000 | 1407 W 79TH ST | Owned by City - | B1-1 | 17 AUBURN GRESHAM | Verified | 6/18/1999 - |
| 20-28-414-021-0000 | 7734 S VINCENNES AVE | Owned by City - | C1-2 | 17 GREATER GRAND CROSSING | Unverified | |
| 20-32-202-030-0000 | 7956 S CARPENTER ST | Owned by City - | RT-4 | 17 AUBURN GRESHAM | Unverified - | |
| 20-29-124-006-0000 | 1269 W 73RD ST | Owned by City - | RS-2 | 17 WEST ENGLEWOOD | Unverified - | |
| 20-29-124-035-0000 | 1262 W 73RD PL | Owned by City - | RS-2 | 17 WEST ENGLEWOOD | Onvermed | |
| 20-33-112-042-0000 | 512 W 81ST ST | Owned by City - | RS-3 | 17 CHATHAM | Unverified - | |
| 20-30-400-001-0000 | 7503 S DAMEN AVE | Owned by City - | M2-2 | 17 AUBURN GRESHAM | Onvermed | |
| 20-30-423-005-0000 | 7717 S HONORE ST | Owned by City - | RS-2 | 17 AUBURN GRESHAM | Unverified - | |
| 20-19-322-001-0000 | 2323 W 69TH ST | Owned by City - | B3-1 | 17 CHICAGO LAWN | Unverified | |
| 20-19-408-021-0000 | 6806 S WINCHESTER AVE | Owned by City - | RS-3 | 17 WEST ENGLEWOOD | Unverified - | |
| 20-20-318-029-0000 | 6934 S BISHOP ST | Owned by City - | RS-3 | 17 WEST ENGLEWOOD | | - |
| 20-19-413-040-0000 | 1712 W 69TH ST | Owned by City - | RS-3 RS-3 | 17 WEST ENGLEWOOD 17 WEST ENGLEWOOD | Unverified - | - |
| 20-19-413-041-0000 20-20-314-032-0000 | 1710 W 69TH ST 6830 S ELIZABETH ST | Owned by City - Owned by City - | RS-3 | 17 WEST ENGLEWOOD 17 WEST ENGLEWOOD | Unverified - | - |
| 20-19-422-002-0000 | 1655 W 69TH ST | Owned by City - | RS-3 | 17 WEST ENGLEWOOD | Unverified | |
| 20-19-311-036-0000 | 6844 S OAKLEY AVE | Owned by City - | RS-2 | 17 CHICAGO LAWN | Verified | 5/31/2017 - |
| 20-29-430-027-0000 | 858 W 79TH ST | Owned by City - | B1-2 | 17 AUBURN GRESHAM | Unverified | ,, |
| 20-29-430-030-0000 | 842 W 79TH ST | Owned by City - | B1-2 | 17 AUBURN GRESHAM | Unverified | _ |
| 20-29-229-029-0000 | 7428 S GREEN ST | Owned by City - | RS-3 | 17 ENGLEWOOD | Verified | 10/22/1979 - |
| 20-19-327-020-0000 | 2011 W 69TH ST | Owned by City - | RS-3 | 17 WEST ENGLEWOOD | Verified | 10/22/2007 - |
| 20-29-423-030-0000 | 7720 S HALSTED ST | Owned by City - | B3-1 | 17 AUBURN GRESHAM | Verified | 12/31/2003 - |
| 20-33-100-013-0000 | 7937 S HALSTED ST | Owned by City - | B1-1 | 17 AUBURN GRESHAM | Verified | 6/15/1999 - |
| 20 22 100 017 0000 | 7957 S HALSTED ST | Owned by City - | B1-1 | 17 AUBURN GRESHAM | Verified | 12/28/1999 - |
| 20-33-100-017-0000 | 7337 3111123123 31 | | | | Varified | |
| 20-33-100-017-0000 20-19-327-018-0000 | 2015 W 69TH ST | Owned by City - | RS-3 | 17 WEST ENGLEWOOD | Verified | 11/15/2010 - |
| | | | RS-3 RS-3 | 17 WEST ENGLEWOOD 17 WEST ENGLEWOOD | Verified | 11/15/2010 - 10/11/2017 - |
| 20-19-327-018-0000 20-20-306-011-0000 20-28-319-006-0000 | 2015 W 69TH ST 6723 S THROOP ST 7725 S NORMAL AVE | Owned by City - Owned by City - Owned by City - | RS-3 RT-4 | 17 WEST ENGLEWOOD 17 GREATER GRAND CROSSING | Verified Unverified | |
| 20-19-327-018-0000 20-20-306-011-0000 20-28-319-006-0000 20-28-320-013-0000 | 2015 W 69TH ST 6723 S THROOP ST 7725 S NORMAL AVE 412 W WINNECONNA PKWY | Owned by City - Owned by City - Owned by City - Owned by City - | RS-3 RT-4 RT-4 | 17 WEST ENGLEWOOD 17 GREATER GRAND CROSSING 17 GREATER GRAND CROSSING | Verified Unverified Unverified | |
| 20-19-327-018-0000 20-20-306-011-0000 20-28-319-006-0000 20-28-320-013-0000 20-28-321-008-0000 | 2015 W 69TH ST 6723 S THROOP ST 7725 S NORMAL AVE 412 W WINNECONNA PKWY 7821 S HALSTED ST | Owned by City - | RS-3 RT-4 RT-4 B1-3 | 17 WEST ENGLEWOOD 17 GREATER GRAND CROSSING 17 GREATER GRAND CROSSING 17 AUBURN GRESHAM | Verified Unverified Unverified Unverified | |
| 20-19-327-018-0000 20-20-306-011-0000 20-28-319-006-0000 20-28-320-013-0000 20-28-321-008-0000 20-32-105-004-0000 | 2015 W 69TH ST 6723 S THROOP ST 7725 S NORMAL AVE 412 W WINNECONNA PKWY 7821 S HALSTED ST 1319 W 79TH ST | Owned by City - | RS-3 RT-4 RT-4 B1-3 B1-2 | 17 WEST ENGLEWOOD 17 GREATER GRAND CROSSING 17 GREATER GRAND CROSSING 17 AUBURN GRESHAM 17 AUBURN GRESHAM | Verified Unverified Unverified Unverified Unverified | |
| 20-19-327-018-0000 20-20-306-011-0000 20-28-319-006-0000 20-28-320-013-0000 20-28-321-008-0000 20-32-105-004-0000 20-33-101-012-0000 | 2015 W 69TH ST 6723 S THROOP ST 7725 S NORMAL AVE 412 W WINNECONNA PKWY 7821 S HALSTED ST 1319 W 79TH ST 7925 S EMERALD AVE | Owned by City - | RS-3 RT-4 RT-4 B1-3 B1-2 RS-3 | 17 WEST ENGLEWOOD 17 GREATER GRAND CROSSING 17 GREATER GRAND CROSSING 17 AUBURN GRESHAM 17 AUBURN GRESHAM 17 AUBURN GRESHAM | Verified Unverified Unverified Unverified Unverified Unverified Unverified | |
| 20-19-327-018-0000 20-20-306-011-0000 20-28-319-006-0000 20-28-320-013-0000 20-32-105-004-0000 20-33-101-012-0000 20-28-312-009-0000 | 2015 W 69TH ST 6723 S THROOP ST 7725 S NORMAL AVE 412 W WINNECONNA PKWY 7821 S HALSTED ST 1319 W 79TH ST 7925 S EMERALD AVE 7641 S NORMAL AVE | Owned by City - | RS-3 RT-4 RT-4 B1-3 B1-2 RS-3 RT-4 | 17 WEST ENGLEWOOD 17 GREATER GRAND CROSSING 17 GREATER GRAND CROSSING 17 AUBURN GRESHAM 17 AUBURN GRESHAM 17 AUBURN GRESHAM 17 GREATER GRAND CROSSING | Verified Unverified Unverified Unverified Unverified Unverified Unverified Unverified | |
| 20-19-327-018-0000 20-20-306-011-0000 20-28-319-006-0000 20-28-320-013-0000 20-28-321-008-0000 20-32-105-004-0000 20-33-101-012-0000 20-28-312-009-0000 20-29-115-009-0000 | 2015 W 69TH ST 6723 S THROOP ST 7725 S NORMAL AVE 412 W WINNECONNA PKWY 7821 S HALSTED ST 1319 W 79TH ST 7925 S EMERALD AVE 7641 S NORMAL AVE 7257 S ASHLAND AVE | Owned by City | RS-3 RT-4 RT-4 B1-3 B1-2 RS-3 RT-4 B3-1 | 17 WEST ENGLEWOOD 17 GREATER GRAND CROSSING 17 GREATER GRAND CROSSING 17 AUBURN GRESHAM 17 AUBURN GRESHAM 17 AUBURN GRESHAM 17 GUBURN GRESHAM 17 GREATER GRAND CROSSING 17 WEST ENGLEWOOD | Verified Unverified Unverified Unverified Unverified Unverified Unverified Unverified Unverified | |
| 20-19-327-018-0000 20-20-306-011-0000 20-28-319-006-0000 20-28-321-008-0000 20-28-321-008-0000 20-33-101-012-0000 20-33-101-012-0000 20-28-312-009-0000 20-33-112-018-0000 | 2015 W 69TH ST 6723 S THROOP ST 7725 S NORMAL AVE 412 W WINNECONNA PKWY 7821 S HALSTED ST 1319 W 79TH ST 7925 S EMERALD AVE 7641 S NORMAL AVE 7257 S ASHLAND AVE 8039 S PARNELL AVE | Owned by City | RS-3 RT-4 RT-4 B1-3 B1-2 RS-3 RT-4 B3-1 RS-3 | 17 WEST ENGLEWOOD 17 GREATER GRAND CROSSING 17 GREATER GRAND CROSSING 17 AUBURN GRESHAM 17 AUBURN GRESHAM 17 AUBURN GRESHAM 17 GREATER GRAND CROSSING 17 WEST ENGLEWOOD 17 CHATHAM | Verified Unverified | |
| 20-19-327-018-0000 20-20-306-011-0000 20-28-319-006-0000 20-28-320-013-0000 20-28-321-008-0000 20-32-105-004-0000 20-33-101-012-0000 20-28-312-009-0000 20-29-115-009-0000 20-29-115-018-0000 20-29-129-031-0000 | 2015 W 69TH ST 6723 S THROOP ST 7725 S NORMAL AVE 412 W WINNECONNA PKWY 7821 S HALSTED ST 1319 W 79TH ST 7925 S EMERALD AVE 7641 S NORMAL AVE 7257 S ASHLAND AVE 8039 S PARNELL AVE 1272 W 74TH ST | Owned by City - | RS-3 RT-4 RT-4 B1-3 B1-2 RS-3 RT-4 B3-1 RS-3 RS-2 | 17 WEST ENGLEWOOD 17 GREATER GRAND CROSSING 17 GREATER GRAND CROSSING 17 AUBURN GRESHAM 17 AUBURN GRESHAM 17 AUBURN GRESHAM 17 GREATER GRAND CROSSING 17 WEST ENGLEWOOD 17 CHATHAM 17 WEST ENGLEWOOD | Verified Unverified | |
| 20-19-327-018-0000 20-20-306-011-0000 20-28-319-006-0000 20-28-320-013-0000 20-28-321-008-0000 20-32-105-004-0000 20-33-101-012-0000 20-28-312-009-0000 20-28-112-009-0000 20-33-112-018-0000 20-29-115-009-0000 20-29-130-0000 20-29-130-0000 20-29-130-0000 | 2015 W 69TH ST 6723 S THROOP ST 7725 S NORMAL AVE 412 W WINNECONNA PKWY 7821 S HALSTED ST 1319 W 79TH ST 7925 S EMERALD AVE 7641 S NORMAL AVE 7257 S ASHLAND AVE 8039 S PARNELL AVE 1272 W 74TH ST 6814 S ELIZABETH ST | Owned by City | RS-3 RT-4 RT-4 B1-3 B1-2 RS-3 RT-4 B3-1 RS-3 RS-2 RS-3 | 17 WEST ENGLEWOOD 17 GREATER GRAND CROSSING 17 GREATER GRAND CROSSING 17 AUBURN GRESHAM 17 AUBURN GRESHAM 17 AUBURN GRESHAM 17 GREATER GRAND CROSSING 17 WEST ENGLEWOOD 17 WEST ENGLEWOOD 17 WEST ENGLEWOOD | Verified Unverified | |
| 20-19-327-018-0000 20-20-306-011-0000 20-28-319-006-0000 20-28-320-013-0000 20-28-321-008-0000 20-32-105-004-0000 20-33-101-012-0000 20-28-312-009-0000 20-29-115-009-0000 20-29-115-018-0000 20-29-129-031-0000 | 2015 W 69TH ST 6723 S THROOP ST 7725 S NORMAL AVE 412 W WINNECONNA PKWY 7821 S HALSTED ST 1319 W 79TH ST 7925 S EMERALD AVE 7641 S NORMAL AVE 7257 S ASHLAND AVE 8039 S PARNELL AVE 1272 W 74TH ST | Owned by City - | RS-3 RT-4 RT-4 B1-3 B1-2 RS-3 RT-4 B3-1 RS-3 RS-2 | 17 WEST ENGLEWOOD 17 GREATER GRAND CROSSING 17 GREATER GRAND CROSSING 17 AUBURN GRESHAM 17 AUBURN GRESHAM 17 AUBURN GRESHAM 17 GREATER GRAND CROSSING 17 WEST ENGLEWOOD 17 CHATHAM 17 WEST ENGLEWOOD | Verified Unverified | |
| 20-19-327-018-0000 20-20-306-011-0000 20-28-319-006-0000 20-28-321-008-0000 20-32-105-004-0000 20-32-105-004-0000 20-32-115-009-0000 20-29-115-009-0000 20-29-115-010-0000 20-29-129-031-0000 20-29-129-031-0000 20-20-314-026-0000 20-20-315-010-0000 20-20-315-010-0000 20-20-315-000000 | 2015 W 69TH ST 6723 S THROOP ST 7725 S NORMAL AVE 412 W WINNECONNA PKWY 7821 S HALSTED ST 1319 W 79TH ST 7925 S EMERALD AVE 7641 S NORMAL AVE 7257 S ASHLAND AVE 8039 S PARNELL AVE 1272 W 74TH ST 6814 S ELIZABETH ST 6827 S ELIZABETH ST 1214 W 69TH ST | Owned by City | RS-3 RT-4 RT-4 B1-3 B1-2 RS-3 RT-4 B3-1 RS-3 RS-2 RS-3 | 17 WEST ENGLEWOOD 17 GREATER GRAND CROSSING 17 GREATER GRAND CROSSING 17 AUBURN GRESHAM 17 AUBURN GRESHAM 17 AUBURN GRESHAM 17 GREATER GRAND CROSSING 17 WEST ENGLEWOOD 17 CHATHAM 17 WEST ENGLEWOOD | Verified Unverified | |
| 20-19-327-018-0000 20-20-306-011-0000 20-28-319-006-0000 20-28-321-008-0000 20-28-321-008-0000 20-33-101-012-0000 20-33-101-012-0000 20-28-312-009-0000 20-33-112-018-0000 20-39-115-019-0000 20-29-115-019-0000 20-20-315-010-0000 20-20-315-010-0000 | 2015 W 69TH ST 6723 S THROOP ST 7725 S NORMAL AVE 412 W WINNECONNA PKWY 7821 S HALSTED ST 1319 W 79TH ST 7925 S EMERALD AVE 7641 S NORMAL AVE 7257 S ASHLAND AVE 8039 S PARNELL AVE 1272 W 74TH ST 6814 S ELIZABETH ST 6827 S ELIZABETH ST | Owned by City | RS-3 RT-4 RT-4 B1-3 B1-2 RS-3 RT-4 B3-1 RS-3 RS-2 RS-3 RS-3 | 17 WEST ENGLEWOOD 17 GREATER GRAND CROSSING 17 GREATER GRAND CROSSING 17 AUBURN GRESHAM 17 AUBURN GRESHAM 17 AUBURN GRESHAM 17 GREATER GRAND CROSSING 17 WEST ENGLEWOOD 17 CHATHAM 17 WEST ENGLEWOOD 17 WEST ENGLEWOOD 17 WEST ENGLEWOOD | Verified Unverified | |
| 20-19-327-018-0000 20-20-306-011-0000 20-28-319-006-0000 20-28-320-013-0000 20-28-321-008-0000 20-38-310-1012-0000 20-33-101-012-0000 20-28-312-009-0000 20-28-312-009-0000 20-29-115-009-0000 20-29-15-009-0000 20-29-15-010-0000 20-20-315-010-0000 20-20-315-010-0000 20-20-315-010-0000 20-20-315-020-0000 20-19-422-008-0000 | 2015 W 69TH ST 6723 S THROOP ST 7725 S NORMAL AVE 412 W WINNECONNA PKWY 7821 S HALSTED ST 1319 W 79TH ST 7925 S EMERALD AVE 7641 S NORMAL AVE 7257 S ASHLAND AVE 8039 S PARNELL AVE 1272 W 74TH ST 6827 S ELIZABETH ST 1214 W 69TH ST | Owned by City | RS-3 RT-4 RT-4 B1-3 B1-2 RS-3 RT-4 B3-1 RS-3 RS-2 RS-3 RS-3 RS-3 | 17 WEST ENGLEWOOD 17 GREATER GRAND CROSSING 17 GREATER GRAND CROSSING 17 AUBURN GRESHAM 17 AUBURN GRESHAM 17 AUBURN GRESHAM 17 GREATER GRAND CROSSING 17 WEST ENGLEWOOD 17 CHATHAM 17 WEST ENGLEWOOD | Verified Unverified | |
| 20-19-327-018-0000 20-20-306-011-0000 20-28-319-006-0000 20-28-321-008-0000 20-28-321-008-0000 20-33-101-012-0000 20-33-101-012-0000 20-33-112-018-0000 20-33-112-018-0000 20-29-115-009-0000 20-20-315-010-0000 20-20-315-010-0000 20-20-315-010-0000 20-20-315-010-0000 20-20-315-010-0000 20-20-315-010-0000 20-20-315-010-0000 20-20-315-010-0000 20-20-315-010-0000 20-20-305-020-00000 20-20-305-020-00000 | 2015 W 69TH ST 6723 S THROOP ST 7725 S NORMAL AVE 412 W WINNECONNA PKWY 7821 S HALSTED ST 1319 W 79TH ST 7925 S EMERALD AVE 7641 S NORMAL AVE 2725 Y ASPLAND AVE 8039 S PARNELL AVE 1272 W 74TH ST 6821 S ELIZABETH ST 1214 W 69TH ST 1641 W 69TH ST 6741 S ADA ST | Owned by City | RS-3 RT-4 RT-4 B1-3 B1-2 RS-3 RT-4 B3-1 RS-3 RS-2 RS-3 RS-3 RS-3 RS-3 | 17 WEST ENGLEWOOD 17 GREATER GRAND CROSSING 17 GREATER GRAND CROSSING 17 AUBURN GRESHAM 17 AUBURN GRESHAM 17 AUBURN GRESHAM 17 GREATER GRAND CROSSING 17 WEST ENGLEWOOD 17 CHATHAM 17 WEST ENGLEWOOD | Verified Unverified | 10/11/2017 |
| 20-19-327-018-0000 20-20-306-011-0000 20-28-319-006-0000 20-28-321-008-0000 20-32-105-004-0000 20-32-105-004-0000 20-32-115-009-0000 20-29-115-009-0000 20-29-112-018-0000 20-29-129-031-0000 20-20-314-026-0000 20-20-315-010-0000 20-20-315-010-0000 20-20-315-010-0000 20-20-315-010-0000 20-20-315-010-0000 20-20-315-010-0000 20-20-315-010-0000 20-20-315-010-0000 20-20-315-010-0000 | 2015 W 69TH ST 6723 S THROOP ST 7725 S NORMAL AVE 412 W WINNECONNA PKWY 7821 S HALSTED ST 1319 W 79TH ST 7925 S EMERALD AVE 7641 S NORMAL AVE 7257 S ASHLAND AVE 8039 S PARNELL AVE 1272 W 74TH ST 6814 S ELIZABETH ST 1214 W 69TH ST 1641 W 69TH ST 16741 S ADA ST 852 W 79TH ST | Owned by City | RS-3 RT-4 B1-3 B1-2 RS-3 RT-4 B3-1 RS-3 RS-2 RS-3 RS-3 RS-3 RS-3 RS-3 RS-3 RS-3 RS-3 | 17 WEST ENGLEWOOD 17 GREATER GRAND CROSSING 17 GREATER GRAND CROSSING 17 AUBURN GRESHAM 17 AUBURN GRESHAM 17 AUBURN GRESHAM 17 GREATER GRAND CROSSING 17 WEST ENGLEWOOD 17 CHATHAM 17 WEST ENGLEWOOD 17 AUBURN GRESHAM | Verified Unverified | 10/11/2017 |
| 20-19-327-018-0000 20-20-306-011-0000 20-28-319-006-0000 20-28-320-013-0000 20-28-321-008-0000 20-32-310-0000 20-33-101-012-0000 20-33-101-012-0000 20-29-115-009-0000 20-33-112-018-0000 20-20-315-010-0000 20-20-315-010-0000 20-20-315-00000 20-20-315-000000 20-20-315-00000 20-20-315-00000 20-20-315-00000 20-20-315-00000 20-20-315-00000 20-20-315-00000 20-20-315-00000 20-20-315-00000 20-20-315-00000 20-20-315-00000 20-20-315-00000 20-20-315-00000 20-20-315-00000 20-20-315-00000 20-20-315-00000 20-20-315-00000 20-20-315-00000 20-20-315-00000 20-20-315-00000 20-20-315-00000 20-20-315-00000 20-20-315-00000 20-20-315-00000 20-20-315-00000 | 2015 W 69TH ST 6723 S THROOP ST 7725 S NORMAL AVE 412 W WINNECONNA PKWY 7821 S HALSTED ST 1319 W 79TH ST 7925 S EMERALD AVE 7641 S NORMAL AVE 8039 S PARNELL AVE 1272 W 74TH ST 6814 S ELIZABETH ST 6827 S ELIZABETH ST 1641 W 69TH ST 1641 W 69TH ST 1641 W 69TH ST 838 W 79TH ST 838 W 79TH ST 334 W 79TH ST 7719 S FIELDING AVE | Owned by City | RS-3 RT-4 B1-3 B1-2 RS-3 RT-4 B3-1 RS-3 RS-2 RS-3 RS-3 RS-3 RS-3 RS-3 RS-3 RS-3 RS-3 | 17 WEST ENGLEWOOD 17 GREATER GRAND CROSSING 17 GREATER GRAND CROSSING 17 GREATER GRAND CROSSING 17 AUBURN GRESHAM 17 AUBURN GRESHAM 17 GREATER GRAND CROSSING 17 WEST ENGLEWOOD 17 CHATHAM 17 WEST ENGLEWOOD 17 AUBURN GRESHAM 17 AUBURN GRESHAM 17 AUBURN GRESHAM 17 GREATER GRAND CROSSING | Verified Unverified | 10/11/2017 |
| 20-19-327-018-0000 20-20-306-011-0000 20-28-319-006-0000 20-28-320-013-0000 20-28-321-008-0000 20-33-101-012-0000 20-33-101-012-0000 20-33-112-018-0000 20-33-112-018-0000 20-29-115-009-0000 20-20-315-010-0000 20-20-315-010-0000 20-20-315-010-0000 20-20-315-010-0000 20-20-315-010-0000 20-20-315-010-0000 20-20-315-010-0000 20-20-315-010-0000 20-20-315-010-0000 20-20-315-010-0000 20-20-315-010-0000 20-20-315-010-0000 20-20-315-010-0000 20-20-315-010-0000 20-20-315-010-0000 20-20-315-010-0000 20-20-315-010-0000 20-20-315-010-0000 20-20-315-010-0000 20-20-315-010-0000 20-20-315-010-0000 20-20-315-010-0000 | 2015 W 69TH ST 6723 S THROOP ST 7725 S NORMAL AVE 412 W WINNECONNA PKWY 7821 S HALSTED ST 1319 W 79TH ST 7925 S EMERALD AVE 7641 S NORMAL AVE 8039 S PARNELL AVE 8039 S PARNELL AVE 1272 W 74TH ST 6814 S EUZABETH ST 6814 S EUZABETH ST 1214 W 69TH ST 1641 W 69TH ST 16741 S ADA ST 852 W 79TH ST 838 W 79TH ST 938 W 79TH ST | Owned by City | RS-3 RT-4 B1-3 B1-2 RS-3 RT-4 B3-1 RS-3 RS-3 RS-3 RS-3 RS-3 RS-3 B1-2 B1-2 | 17 WEST ENGLEWOOD 17 GREATER GRAND CROSSING 17 GREATER GRAND CROSSING 17 AUBURN GRESHAM 17 AUBURN GRESHAM 17 AUBURN GRESHAM 17 GREATER GRAND CROSSING 17 WEST ENGLEWOOD 17 CHATHAM 17 WEST ENGLEWOOD 17 AUBURN GRESHAM 17 AUBURN GRESHAM 17 AUBURN GRESHAM 17 GREATER GRAND CROSSING 17 WEST ENGLEWOOD | Verified Unverified | 10/11/2017 |
| 20-19-327-018-0000 20-20-306-011-0000 20-28-319-006-0000 20-28-320-013-0000 20-28-321-008-0000 20-33-101-012-0000 20-33-101-012-0000 20-33-112-018-0000 20-33-112-018-0000 20-29-115-009-0000 20-29-115-010-0000 20-20-315-010-0000 20-20-315-010-0000 20-20-315-010-0000 20-20-315-010-0000 20-20-315-010-0000 20-20-315-010-0000 20-29-430-028-0000 20-29-430-028-0000 20-29-438-010-0000 20-29-438-010-0000 20-29-438-010-0000 20-29-438-010-0000 20-29-438-010-0000 20-29-438-010-0000 20-29-438-010-0000 20-29-438-010-0000 20-29-438-010-0000 20-29-438-010-0000 20-29-438-010-0000 20-29-438-010-0000 20-29-438-010-0000 | 2015 W 69TH ST 6723 S THROOP ST 7725 S NORMAL AVE 412 W WINNECONNA PKWY 7821 S HALSTED ST 1319 W 79TH ST 7925 S EMERALD AVE 7641 S NORMAL AVE 8039 S PARNELL AVE 1272 W 74TH ST 6814 S ELIZABETH ST 6814 S ELIZABETH ST 1214 W 69TH ST 1641 W 69TH ST 16741 S ADA ST 852 W 79TH ST 838 W 79TH ST 934 W 79TH ST | Owned by City | RS-3 RT-4 B1-3 B1-2 RS-3 RT-4 B3-1 RS-3 RS-3 RS-3 RS-3 RS-3 B1-2 B1-2 RT-4 M2-2 RT-4 | 17 WEST ENGLEWOOD 17 GREATER GRAND CROSSING 17 GREATER GRAND CROSSING 17 AUBURN GRESHAM 17 AUBURN GRESHAM 17 AUBURN GRESHAM 17 GREATER GRAND CROSSING 17 WEST ENGLEWOOD 17 CHATHAM 17 WEST ENGLEWOOD 17 AUBURN GRESHAM 17 AUBURN GRESHAM 17 AUBURN GRESHAM 17 GREATER GRAND CROSSING 17 WEST ENGLEWOOD 17 WEST ENGLEWOOD 18 AUBURN GRESHAM 19 GREATER GRAND CROSSING 19 WEST ENGLEWOOD 17 WEST ENGLEWOOD | Verified Unverified | 10/11/2017 |
| 20-19-327-018-0000 20-20-306-011-0000 20-28-319-006-0000 20-28-320-013-0000 20-28-321-008-0000 20-28-321-008-0000 20-32-105-004-0000 20-33-101-012-0000 20-28-312-009-0000 20-33-112-018-0000 20-29-139-0000 20-29-139-0000 20-20-315-000000 20-20-315-0000000 20-20-315-000000 20-29-310-0000 20-29-310-0000 20-29-310-0000 20-29-310-0000 20-29-310-0000 20-29-318-010-0000 20-29-318-010-0000 20-29-318-010-0000 20-29-318-010-0000 20-29-416-0006-0000 20-29-416-006-0000 20-29-416-006-0000 | 2015 W 69TH ST 6723 S THROOP ST 7725 S NORMAL AVE 412 W WINNECONNA PKWY 7821 S HALSTED ST 1319 W 79TH ST 7925 S EMERALD AVE 7641 S NORMAL AVE 8039 S PARNELL AVE 1272 W 74TH ST 6814 S ELIZABETH ST 6821 S ELIZABETH ST 1641 W 69TH ST 1641 W 69TH ST 1641 W 69TH ST 1641 W 79TH ST 1838 W 79TH ST 1719 S HELDING AVE 7449 S ASHLAND AVE 7449 S ASHLAND AVE 7713 S RACINE AVE 7713 S RACINE AVE 7711 S PEDRIA ST | Owned by City | RS-3 RT-4 B1-3 B1-2 RS-3 RT-4 B3-1 RS-3 RS-2 RS-3 RS-3 RS-3 RS-3 RS-3 RS-3 RS-3 RS-3 | 17 WEST ENGLEWOOD 17 GREATER GRAND CROSSING 17 GREATER GRAND CROSSING 17 GREATER GRAND CROSSING 17 AUBURN GRESHAM 17 AUBURN GRESHAM 17 GREATER GRAND CROSSING 17 WEST ENGLEWOOD 17 CHATHAM 17 WEST ENGLEWOOD 17 GRESHAM 17 AUBURN GRESHAM 17 AUBURN GRESHAM 17 GREATER GRAND CROSSING 17 WEST ENGLEWOOD 17 AUBURN GRESHAM 17 GREATER GRAND CROSSING 17 WEST ENGLEWOOD 17 AUBURN GRESHAM 17 AUBURN GRESHAM | Verified Unverified | 10/11/2017 |
| 20-19-327-018-0000 20-20-306-011-0000 20-28-319-006-0000 20-28-320-013-0000 20-28-321-008-0000 20-32-105-004-0000 20-33-101-012-0000 20-33-101-012-0000 20-33-112-018-0000 20-29-115-009-0000 20-29-129-031-0000 20-20-315-010-0000 20-20-315-010-0000 20-20-315-020-0000 20-20-305-020-0000 20-29-430-028-0000 20-29-430-028-0000 20-29-430-0328-0000 20-29-418-010-0000 20-29-418-010-0000 20-29-418-010-0000 20-29-418-010-0000 20-29-418-010-0000 20-29-418-010-0000 20-29-418-010-0000 20-29-418-010-0000 20-29-418-010-0000 20-29-418-010-0000 20-29-418-010-0000 20-29-418-010-0000 20-29-418-010-0000 20-29-418-010-0000 20-29-418-010-0000 20-29-418-010-0000 20-29-418-010-0000 | 2015 W 69TH ST 6723 S THROOP ST 7725 S NORMAL AVE 412 W WINNECONNA PKWY 7821 S HALSTED ST 1319 W 79TH ST 7925 S EMERALD AVE 7641 S NORMAL AVE 2757 S ASHLAND AVE 8039 S PARNELL AVE 1272 W 74TH ST 6827 S ELIZABETH ST 6827 S ELIZABETH ST 1244 W 69TH ST 1641 W 69TH ST 1641 W 69TH ST 6741 S ADA ST 852 W 79TH ST 934 W 79TH ST 934 W 79TH ST 934 W 79TH ST 7719 S FIELDING AVE 7713 S RACINE AVE 7713 S RACINE AVE 7713 S RACINE AVE 7713 S PACINE AST 7809 S HALSTED ST | Owned by City | RS-3 RT-4 B1-3 B1-2 RS-3 RT-4 B3-1 RS-3 RS-3 RS-3 RS-3 RS-3 B1-2 B1-2 B1-2 RT-4 RS-3 RS-3 RS-3 RS-3 RS-3 RS-3 RS-3 RS-3 | 17 WEST ENGLEWOOD 17 GREATER GRAND CROSSING 17 GREATER GRAND CROSSING 17 AUBURN GRESHAM 17 AUBURN GRESHAM 17 AUBURN GRESHAM 17 GREATER GRAND CROSSING 17 WEST ENGLEWOOD 17 CHATHAM 17 WEST ENGLEWOOD 17 AUBURN GRESHAM 17 AUBURN GRESHAM 17 GREATER GRAND CROSSING 17 WEST ENGLEWOOD 17 WEST ENGLEWOOD 17 AUBURN GRESHAM | Verified Unverified | 10/11/2017 |
| 20-19-327-018-0000 20-20-306-011-0000 20-28-319-006-0000 20-28-321-008-0000 20-28-321-008-0000 20-33-101-012-0000 20-33-101-012-0000 20-33-112-018-0000 20-33-112-018-0000 20-29-115-009-0000 20-29-115-00000 20-20-315-010-0000 20-20-315-010-0000 20-20-315-010-0000 20-20-315-010-0000 20-20-315-010-0000 20-29-430-0000 20-29-430-0000 20-29-430-0000 20-29-430-0000 20-29-430-0000 20-29-4318-010-0000 20-29-410-0000 20-29-410-00000 20-29-411-00000 20-29-411-00000 20-29-411-000000 20-28-311-0000000 20-28-311-0000000000000000000000000000000000 | 2015 W 69TH ST 6723 S THROOP ST 7725 S NORMAL AVE 412 W WINNECONNA PKWY 7821 S HALSTED ST 1319 W 79TH ST 7925 S EMERALD AVE 7641 S NORMAL AVE 8039 S PARNELL AVE 8039 S PARNELL AVE 1272 W 74TH ST 6814 S EUIZABETH ST 1214 W 69TH ST 1641 W 69TH ST 1641 W 69TH ST 6741 S ADA ST 852 W 79TH ST 838 W 79TH ST 934 S FIELDING AVE 7710 S PEORIA ST 7719 S FACINE AVE 7710 S PEORIA ST 7805 S HALSTED ST 7805 S HALSTED ST | Owned by City | RS-3 RT-4 B1-3 B1-2 RS-3 RT-4 B3-1 RS-3 RS-3 RS-3 RS-3 RS-3 B1-2 B1-2 RT-4 RS-3 B1-2 RT-4 B1-1 RS-3 B1-3 | 17 WEST ENGLEWOOD 17 GREATER GRAND CROSSING 17 GREATER GRAND CROSSING 17 GREATER GRAND CROSSING 17 AUBURN GRESHAM 17 AUBURN GRESHAM 17 AUBURN GRESHAM 18 GREATER GRAND CROSSING 17 WEST ENGLEWOOD 17 CHATHAM 17 WEST ENGLEWOOD 17 AUBURN GRESHAM 17 AUBURN GRESHAM 17 GREATER GRAND CROSSING 17 WEST ENGLEWOOD 17 WEST ENGLEWOOD 17 AUBURN GRESHAM | Verified Unverified | 10/11/2017 |
| 20-19-327-018-0000 20-20-306-011-0000 20-28-319-006-0000 20-28-321-008-0000 20-28-321-008-0000 20-28-321-008-0000 20-32-105-004-0000 20-33-101-012-0000 20-28-312-009-0000 20-33-112-018-0000 20-29-131-010-0000 20-29-131-010-0000 20-20-315-010-0000 20-20-315-00000 20-20-315-00000 20-29-340-0000 20-29-340-0000 20-29-340-0000 20-29-340-0000 20-29-318-010-0000 20-29-416-0000 20-29-416-0000 20-29-416-0000 20-29-416-0000 20-29-416-0000 20-29-416-0000 20-29-410-0000 20-29-431-0000 20-28-321-004-0000 20-28-321-004-0000 20-28-321-004-0000 20-28-321-004-0000 20-28-321-004-0000 20-28-321-004-0000 20-28-321-004-0000 20-28-321-004-0000 | 2015 W 69TH ST 6723 S THROOP ST 7725 S NORMAL AVE 412 W WINNECONNA PKWY 7821 S HALSTED ST 1319 W 79TH ST 7925 S EMERALD AVE 7641 S NORMAL AVE 7257 S ASHLAND AVE 8039 S PARNELL AVE 1272 W 74TH ST 6814 S ELIZABETH ST 6821 S ELIZABETH ST 1214 W 69TH ST 1641 W 69TH ST 1641 W 69TH ST 16741 S ADA ST 832 W 79TH ST 934 W 79TH ST 934 W 79TH ST 934 W 79TH ST 7719 S FIELDING AVE 7713 S RACINE AVE 7713 S RACINE AVE 7713 S RACINE AVE 7710 S PEORIA ST 7805 S HALSTED ST 7825 S HALSTED ST 7825 S HALSTED ST | Owned by City | RS-3 RT-4 B1-3 B1-2 RS-3 RT-4 B3-1 RS-3 RS-2 RS-3 RS-3 RS-3 RS-3 RS-3 RS-3 RS-3 RS-3 | 17 WEST ENGLEWOOD 17 GREATER GRAND CROSSING 17 GREATER GRAND CROSSING 17 GREATER GRAND CROSSING 17 AUBURN GRESHAM 17 AUBURN GRESHAM 17 GREATER GRAND CROSSING 17 WEST ENGLEWOOD 17 CHATHAM 17 WEST ENGLEWOOD 17 GRESTENGLEWOOD 17 WEST ENGLEWOOD 17 AUBURN GRESHAM 17 AUBURN GRESHAM 17 GREATER GRAND CROSSING 17 WEST ENGLEWOOD 17 AUBURN GRESHAM | Verified Unverified | 10/11/2017 |
| 20-19-327-018-0000 20-20-306-011-0000 20-28-319-006-0000 20-28-321-008-0000 20-28-321-008-0000 20-32-105-004-0000 20-33-101-012-0000 20-33-101-012-0000 20-33-112-018-0000 20-29-115-009-0000 20-29-129-031-0000 20-20-315-010-0000 20-20-315-010-0000 20-20-315-020-0000 20-20-305-020-0000 20-29-430-028-0000 20-29-430-028-0000 20-29-430-028-0000 20-29-416-006-0000 20-29-416-006-0000 20-29-416-006-0000 20-29-416-006-0000 20-29-311-0000 20-28-321-004-0000 20-28-321-004-0000 20-28-321-004-0000 20-28-321-004-0000 20-28-321-101-00000 20-28-321-101-00000 20-28-321-101-00000 20-28-321-101-00000 20-28-321-101-00000 20-28-321-101-00000 20-28-321-101-00000 | 2015 W 69TH ST 6723 S THROOP ST 7725 S NORMAL AVE 412 W WINNECONNA PKWY 7821 S HALSTED ST 1319 W 79TH ST 7925 S EMERALD AVE 7641 S NORMAL AVE 2757 S ASHLAND AVE 8039 S PARNELL AVE 1272 W 74TH ST 6827 S ELIZABETH ST 6827 S ELIZABETH ST 1241 W 69TH ST 12641 W 69TH ST 1641 W 69TH ST 1641 W 69TH ST 1719 S PIELDING AVE 7713 S ASHLAND AVE 7713 S ASHLAND AVE 7713 S FIELDING AVE 7713 S RACINE AVE 7713 S RACINE AVE 7713 S PAGINE AVE 7713 S PAGINE ST 7809 S HALSTED ST 7825 S HALSTED ST 7835 S HALSTED ST 7835 S HALSTED ST | Owned by City | RS-3 RT-4 B1-3 B1-2 RS-3 RT-4 B3-1 RS-3 RS-3 RS-3 RS-3 RS-3 B1-2 B1-2 B1-2 B1-1 RS-3 B1-3 B1-3 | 17 WEST ENGLEWOOD 17 GREATER GRAND CROSSING 17 GREATER GRAND CROSSING 17 AUBURN GRESHAM 17 AUBURN GRESHAM 17 AUBURN GRESHAM 17 GREATER GRAND CROSSING 17 WEST ENGLEWOOD 17 CHATHAM 17 WEST ENGLEWOOD 17 AUBURN GRESHAM | Verified Unverified | 10/11/2017 |
| 20-19-327-018-0000 20-20-306-011-0000 20-28-319-006-0000 20-28-321-008-0000 20-28-321-008-0000 20-33-101-012-0000 20-33-101-012-0000 20-33-112-018-0000 20-33-112-018-0000 20-33-112-018-0000 20-29-115-009-0000 20-20-315-010-0000 20-20-315-010-0000 20-20-315-010-0000 20-20-315-010-0000 20-20-315-010-0000 20-29-430-028-0000 20-29-430-0000 20-29-430-0000 20-29-431-00000 20-29-431-00000 20-29-431-00000 20-29-431-00000 20-29-431-00000 20-29-431-00000 20-29-431-00000 20-28-331-000000 20-28-331-0000000 20-28-331-0000000000000000000000000000000000 | 2015 W 69TH ST 6723 S THROOP ST 7725 S NORMAL AVE 412 W WINNECONNA PKWY 7821 S HALSTED ST 1319 W 79TH ST 7925 S EMERALD AVE 7641 S NORMAL AVE 8039 S PARNELL AVE 1272 W 74TH ST 6814 S ELIZABETH ST 6814 S ELIZABETH ST 1214 W 69TH ST 6741 S ADA ST 852 W 79TH ST 838 W 79TH ST 934 W 79TH ST 934 W 79TH ST 934 W 79TH ST 7719 S FIELDING AVE 7710 S PEORIA ST 7809 S HALSTED ST 7825 S HALSTED ST 7835 S HALSTED ST 7835 S HALSTED ST 7845 S HALSTED ST | Owned by City | RS-3 RT-4 B1-3 B1-2 RS-3 RT-4 B3-1 RS-3 RS-3 RS-3 RS-3 RS-3 RS-3 B1-2 B1-2 RT-4 M2-2 B1-1 RS-3 B1-3 B1-3 B1-3 B1-3 B1-3 B1-3 | 17 WEST ENGLEWOOD 17 GREATER GRAND CROSSING 17 GREATER GRAND CROSSING 17 GREATER GRAND CROSSING 17 AUBURN GRESHAM 17 AUBURN GRESHAM 17 AUBURN GRESHAM 18 GREATER GRAND CROSSING 17 WEST ENGLEWOOD 17 CHATHAM 19 WEST ENGLEWOOD 17 AUBURN GRESHAM | Verified Unverified | 10/11/2017 |
| 20-19-327-018-0000 20-20-306-011-0000 20-28-319-006-0000 20-28-321-008-0000 20-28-321-008-0000 20-28-321-008-0000 20-32-105-004-0000 20-33-101-012-0000 20-28-312-009-0000 20-33-112-018-0000 20-29-131-0000 20-29-131-0000 20-20-315-00000 20-20-315-00000 20-20-315-00000 20-29-430-0000 20-29-430-0000 20-29-430-0000 20-29-430-0000 20-29-430-0000 20-29-430-0000 20-29-430-0000 20-28-311-0000 20-28-311-00000 20-28-311-00000 20-28-311-00000 20-28-311-010000 20-28-311-010000 20-28-311-010000 20-28-311-010000 20-28-311-010000 20-28-311-010000 20-28-311-010000 20-28-311-010000 20-28-311-010000 20-28-311-010000 20-28-311-010000 20-28-311-010000 | 2015 W 69TH ST 6723 S THROOP ST 7725 S NORMAL AVE 412 W WINNECONNA PKWY 7821 S HALSTED ST 1319 W 79TH ST 7925 S EMERALD AVE 7641 S NORMAL AVE 2757 S ASHLAND AVE 8039 S PARNELL AVE 1272 W 74TH ST 6824 S ELIZABETH ST 6824 S ELIZABETH ST 16214 W 69TH ST 1641 W 69TH ST 1641 W 69TH ST 1641 W 79TH ST 1838 W 79TH ST 1934 W 79TH ST 1934 W 79TH ST 1935 S RACINE AVE 1713 S RACINE AVE 1713 S RACINE AVE 1713 S PACINE AVE 1783 S HALSTED ST 17835 S HALSTED ST 17845 S HALSTED ST 1784 S S HALSTED ST 1785 W 79TH ST 1786 S S HALSTED ST 1786 S S HALSTED ST 1786 S S HALSTED ST 1787 W 79TH ST 1797 W 79TH ST 1797 W 79TH ST 1797 S PERSON ST 1797 W 79TH ST 1797 S PERSON ST 1797 W 79TH ST 1797 S PERSON ST 1797 S PERSON ST 1797 W 79TH ST 1797 S PERSON ST 1797 S PERSON ST 1797 S PERSON ST 1797 W 79TH ST 1797 S PERSON ST 1797 S PERSON ST 1797 S PERSON ST 1797 S PERSON ST 1797 W 79TH ST 1797 S PERSON ST 17 | Owned by City | RS-3 RT-4 B1-3 B1-2 RS-3 RT-4 B3-1 RS-3 RS-2 RS-3 RS-3 RS-3 RS-3 RS-3 RS-3 B1-2 B1-2 B1-2 B1-1 RS-3 B1-3 B1-3 B1-3 B1-3 B1-3 B1-3 B1-3 B1 | 17 WEST ENGLEWOOD 17 GREATER GRAND CROSSING 17 GREATER GRAND CROSSING 17 GREATER GRAND CROSSING 17 AUBURN GRESHAM 17 AUBURN GRESHAM 17 GREATER GRAND CROSSING 17 WEST ENGLEWOOD 17 AUBURN GRESHAM | Verified Unverified | 10/11/2017 |
| 20-19-327-018-0000 20-20-306-011-0000 20-28-319-006-0000 20-28-320-013-0000 20-28-321-008-0000 20-32-105-004-0000 20-33-101-012-0000 20-33-101-012-0000 20-33-112-018-0000 20-29-115-009-0000 20-29-129-031-0000 20-20-315-010-0000 20-20-315-010-0000 20-20-315-020-0000 20-29-340-028-0000 20-29-430-032-0000 20-29-430-032-0000 20-29-430-032-0000 20-29-438-030-0000 20-29-416-006-0000 20-28-318-010-0000 20-28-311-009-0000 20-28-311-009-0000 20-28-311-009-0000 20-28-311-009-0000 20-28-311-009-0000 20-28-311-009-0000 20-28-311-009-0000 20-28-311-009-0000 20-28-311-009-0000 20-28-311-009-0000 20-28-311-009-0000 20-28-311-009-0000 20-28-311-009-0000 20-29-318-010-0000 20-28-311-009-0000 20-28-311-009-0000 20-29-318-010-0000 20-28-311-009-0000 20-29-318-010-0000 20-29-318-010-0000 20-29-318-010-0000 | 2015 W 69TH ST 6723 S THROOP ST 7725 S NORMAL AVE 412 W WINNECONNA PKWY 7821 S HALSTED ST 1319 W 79TH ST 7925 S EMERALD AVE 7641 S NORMAL AVE 2725 Y ASHLAND AVE 8039 S PARNELL AVE 1272 W 74TH ST 6827 S EULZABETH ST 6827 S EULZABETH ST 1641 W 69TH ST 1641 W 69TH ST 1641 W 69TH ST 1641 W 69TH ST 1719 S FIELDING AVE 7719 S FIELDING ST 7710 S PEORIA ST 7809 S HALSTED ST 7825 S HALSTED ST 7825 S HALSTED ST 7835 S HALSTED ST 7836 S S HALSTED ST 7837 S ABERDEEN ST 7619 S EGGLESTON AVE | Owned by City | RS-3 RT-4 B1-3 B1-2 RS-3 RT-4 B3-3 RS-2 RS-3 RS-3 RS-3 RS-3 B1-2 B1-2 RS-3 RS-3 B1-2 B1-2 RT-4 RS-3 B1-3 B1-3 B1-3 B1-3 B1-3 B1-3 B1-3 B1 | 17 WEST ENGLEWOOD 17 GREATER GRAND CROSSING 17 GREATER GRAND CROSSING 17 AUBURN GRESHAM 17 AUBURN GRESHAM 17 AUBURN GRESHAM 17 GREATER GRAND CROSSING 17 WEST ENGLEWOOD 17 CHATHAM 17 WEST ENGLEWOOD 17 AUBURN GRESHAM 17 ENGLEWOOD 17 GREATER GRAND CROSSING | Verified Unverified | 10/11/2017 |
| 20-19-327-018-0000 20-20-306-011-0000 20-28-319-006-0000 20-28-321-008-0000 20-28-321-008-0000 20-33-101-012-0000 20-33-101-012-0000 20-33-112-018-0000 20-33-112-018-0000 20-33-112-018-0000 20-29-115-009-0000 20-20-315-010-0000 20-20-315-010-0000 20-20-315-010-0000 20-20-315-010-0000 20-20-315-010-0000 20-29-430-0000 20-29-430-0000 20-29-430-0000 20-29-430-0000 20-29-431-00000 20-29-431-00000 20-29-431-00000 20-29-431-00000 20-29-431-00000 20-29-431-00000 20-29-431-00000 20-29-431-00000 20-28-321-011-00000 20-28-321-011-00000 20-28-321-011-00000 20-28-331-0000000 20-28-331-0000000000000000000000000000000000 | 2015 W 69TH ST 6723 S THROOP ST 7725 S NORMAL AVE 412 W WINNECONNA PKWY 7821 S HALSTED ST 1319 W 79TH ST 7925 S EMERALD AVE 7641 S NORMAL AVE 8039 S PARNELL AVE 1272 W 74TH ST 6814 S ELIZABETH ST 6814 S ELIZABETH ST 1214 W 69TH ST 1641 W 69TH ST 16741 S ADA ST 852 W 79TH ST 838 W 79TH ST 934 W 79TH ST 934 W 79TH ST 7719 S FIELDING AVE 7710 S PEORIA ST 7809 S HALSTED ST 7805 S HALSTED ST 7825 S HALSTED ST 7835 S HALSTED ST 7837 S ABERDEEN ST 7619 S EGGLESTON AVE 7710 S FIELDING AVE | Owned by City | RS-3 RT-4 B1-3 B1-2 RS-3 RT-4 B3-1 RS-3 RS-3 RS-3 RS-3 RS-3 B1-2 B1-2 RT-4 M2-2 B1-1 RS-3 B1-3 B1-3 B1-3 B1-3 B1-3 B1-3 RS-3 RS-3 RS-3 RT-4 RS-3 RS-3 RS-3 RS-3 RS-3 RS-3 RS-3 RS-3 | 17 WEST ENGLEWOOD 17 GREATER GRAND CROSSING 17 GREATER GRAND CROSSING 17 GREATER GRAND CROSSING 17 AUBURN GRESHAM 17 AUBURN GRESHAM 17 GREATER GRAND CROSSING 17 WEST ENGLEWOOD 17 AUBURN GRESHAM | Verified Unverified | 10/11/2017 |
| 20-19-327-018-0000 20-20-306-011-0000 20-28-319-006-0000 20-28-320-013-0000 20-28-321-008-0000 20-28-321-008-0000 20-38-105-004-0000 20-38-101-012-0000 20-28-312-009-0000 20-29-115-009-0000 20-29-115-009-0000 20-29-130-0000 20-20-315-010-0000 20-20-315-010-0000 20-20-315-010-0000 20-29-430-020-0000 20-29-430-020-0000 20-29-430-020-0000 20-29-430-020-0000 20-29-430-0000 20-29-431-0000 20-28-318-010-0000 20-28-311-010-0000 20-28-311-010-0000 20-28-311-010-0000 20-28-311-010-0000 20-28-311-010-0000 20-28-311-010-0000 20-28-311-010-0000 20-28-311-010-0000 20-28-311-010-0000 20-28-311-010-0000 20-28-311-010-0000 20-28-311-010-0000 20-28-311-010-0000 20-28-311-010-0000 20-28-311-010-0000 20-28-311-010-0000 20-28-311-010-0000 20-28-311-010-0000 20-28-311-010-0000 20-28-311-010-0000 20-28-311-010-0000 20-28-311-010-0000 20-28-311-010-0000 20-28-311-010-0000 | 2015 W 69TH ST 6723 S THROOP ST 7725 S NORMAL AVE 412 W WINNECONNA PKWY 7821 S HALSTED ST 1319 W 79TH ST 7925 S EMERALD AVE 7641 S NORMAL AVE 2757 S ASHLAND AVE 8039 S PARNELL AVE 1272 W 74TH ST 6824 S ELIZABETH ST 6824 S ELIZABETH ST 1641 W 69TH ST 1641 W 69TH ST 1641 W 69TH ST 16741 S ADA ST 852 W 79TH ST 334 W 79TH ST 7719 S PIELDING AVE 7449 S ASHLAND AVE 7713 S RACINE AVE 7713 S RACINE AVE 7713 S PASTED ST 7805 S HALSTED ST 7825 S HALSTED ST 7845 S HALSTED ST 7845 S HALSTED ST 7872 S GEIESTON AVE 7737 S FERDING ST 7737 S ABERDEEN ST 7619 S EGGIESTON AVE 7731 S FEGELING AVE | Owned by City | RS-3 RT-4 B1-3 B1-2 RS-3 RT-4 B3-3 RS-2 RS-3 RS-3 RS-3 RS-3 B1-2 B1-2 RS-3 RS-3 B1-2 B1-2 RT-4 RS-3 B1-3 B1-3 B1-3 B1-3 B1-3 B1-3 B1-3 B1 | 17 WEST ENGLEWOOD 17 GREATER GRAND CROSSING 17 GREATER GRAND CROSSING 17 AUBURN GRESHAM 17 AUBURN GRESHAM 17 AUBURN GRESHAM 17 GREATER GRAND CROSSING 17 WEST ENGLEWOOD 17 CHATHAM 17 WEST ENGLEWOOD 17 AUBURN GRESHAM 17 AUBURN GRESHAM 17 AUBURN GRESHAM 17 GREATER GRAND CROSSING 17 WEST ENGLEWOOD 18 GRESHAM 17 AUBURN GRESHAM 17 GREATER GRAND CROSSING 17 GREATER GRAND CROSSING 17 CHATHAM | Verified Unverified | 10/11/2017 |
| 20-19-327-018-0000 20-20-306-011-0000 20-28-319-006-0000 20-28-321-008-0000 20-28-321-008-0000 20-33-101-012-0000 20-33-101-012-0000 20-33-112-018-0000 20-33-112-018-0000 20-33-112-018-0000 20-29-115-009-0000 20-20-315-010-0000 20-20-315-010-0000 20-20-315-010-0000 20-20-315-010-0000 20-20-315-010-0000 20-29-430-0000 20-29-430-0000 20-29-430-0000 20-29-430-0000 20-29-431-00000 20-29-431-00000 20-29-431-00000 20-29-431-00000 20-29-431-00000 20-29-431-00000 20-29-431-00000 20-29-431-00000 20-28-321-011-00000 20-28-321-011-00000 20-28-321-011-00000 20-28-331-0000000 20-28-331-0000000000000000000000000000000000 | 2015 W 69TH ST 6723 S THROOP ST 7725 S NORMAL AVE 412 W WINNECONNA PKWY 7821 S HALSTED ST 1319 W 79TH ST 7925 S EMERALD AVE 7641 S NORMAL AVE 2725 Y ASHLAND AVE 8039 S PARNELL AVE 1272 W 74TH ST 6827 S ELIZABETH ST 6827 S ELIZABETH ST 1641 W 69TH ST 1641 W 69TH ST 1641 W 69TH ST 1641 W 69TH ST 1719 S FIELDING AVE 7713 S RACINE AVE 7713 S RACINE AVE 7713 S RACINE AVE 7713 S RACINE AVE 7713 S PASHLATED ST 7825 S HALSTED ST 7825 S HALSTED ST 7825 S HALSTED ST 7837 S ABERDEEN ST 7619 S EGGLESTON AVE 7701 S FIELDING AVE 7713 F SEGLESTON AVE 7715 S FEGLESTON AVE 7717 S T S REGLESTON AVE 7719 S FIELDING ST 7827 S ABERDEEN ST 7827 S ABERDEEN ST 7619 S EGGLESTON AVE 7701 S FIELDING AVE | Owned by City | RS-3 RT-4 B1-3 B1-2 RS-3 RT-4 B3-1 RS-3 RS-2 RS-3 RS-3 RS-3 RS-3 RS-3 RS-3 B1-2 B1-2 B1-1 RS-3 B1-3 B1-3 B1-3 B1-3 B1-3 B1-3 B1-3 B1 | 17 WEST ENGLEWOOD 17 GREATER GRAND CROSSING 17 GREATER GRAND CROSSING 17 GREATER GRAND CROSSING 17 AUBURN GRESHAM 17 AUBURN GRESHAM 17 AUBURN GRESHAM 18 GREATER GRAND CROSSING 17 WEST ENGLEWOOD 17 CHATHAM 19 WEST ENGLEWOOD 17 AUBURN GRESHAM 18 AUBURN GRESHAM 19 AUBURN GRESHAM 19 AUBURN GRESHAM 19 AUBURN GRESHAM 10 AUBURN GRESHAM 10 AUBURN GRESHAM 11 AUBURN GRESHAM 17 AUBURN GRESHAM 18 AUBURN GRESHAM 19 AUBURN GRESHAM 19 AUBURN GRESHAM 19 AUBURN GRESHAM 19 AUBURN GRESHAM 10 AUBURN GRESHAM 10 AUBURN GRESHAM 10 AUBURN GRESHAM 11 AU | Verified Unverified | 10/11/2017 |
| 20-19-327-018-0000 20-20-306-011-0000 20-28-319-006-0000 20-28-320-013-0000 20-28-321-008-0000 20-32-105-004-0000 20-33-101-012-0000 20-33-101-012-0000 20-33-112-018-0000 20-29-115-009-0000 20-29-129-031-0000 20-20-315-010-0000 20-20-315-010-0000 20-20-315-020-0000 20-29-310-0000 20-29-310-0000 20-29-310-0000 20-29-310-0000 20-29-410-0000 20-29-410-0000 20-29-410-0000 20-28-318-010-0000 20-28-318-010-0000 20-28-318-010-0000 20-28-318-010-0000 20-28-318-010-0000 20-28-318-010-0000 20-28-318-010-0000 20-28-318-010-0000 20-28-318-010-0000 20-28-318-010-0000 20-28-318-010-0000 20-28-318-010-0000 20-28-318-010-0000 20-28-318-010-0000 20-28-318-010-0000 20-28-318-010-0000 20-38-318-010-0000 20-38-318-010-0000 20-38-318-010-0000 20-38-318-010-0000 20-38-318-010-0000 20-38-318-010-0000 20-38-318-010-0000 20-38-318-010-0000 20-38-318-010-0000 20-38-318-010-0000 20-38-318-010-0000 20-38-318-010-0000 20-38-318-010-0000 20-38-318-010-0000 20-38-318-010-0000 | 2015 W 69TH ST 6723 S THROOP ST 7725 S NORMAL AVE 412 W WINNECONNA PKWY 7821 S HALSTED ST 1319 W 79TH ST 7925 S EMERALD AVE 7641 S NORMAL AVE 2757 S ASHLAND AVE 8039 S PARNELL AVE 1272 W 74TH ST 6824 S ELIZABETH ST 6824 S ELIZABETH ST 1641 W 69TH ST 1641 W 69TH ST 1641 W 69TH ST 16741 S ADA ST 852 W 79TH ST 334 W 79TH ST 7719 S PIELDING AVE 7449 S ASHLAND AVE 7713 S RACINE AVE 7713 S RACINE AVE 7713 S PASTED ST 7805 S HALSTED ST 7825 S HALSTED ST 7845 S HALSTED ST 7845 S HALSTED ST 7872 S GEIESTON AVE 7737 S FERDING ST 7737 S ABERDEEN ST 7619 S EGGIESTON AVE 7731 S FEGELING AVE | Owned by City | RS-3 RT-4 B1-3 B1-2 RS-3 RT-4 B3-1 RS-3 RS-2 RS-3 RS-3 RS-3 B1-2 B1-2 B1-2 RT-4 M2-2 B1-1 RS-3 B1-3 B1-3 B1-3 B1-3 B1-3 B1-3 B1-3 RT-4 RT-4 RT-4 RS-3 RS-2 | 17 WEST ENGLEWOOD 17 GREATER GRAND CROSSING 17 GREATER GRAND CROSSING 17 AUBURN GRESHAM 17 AUBURN GRESHAM 17 AUBURN GRESHAM 17 GREATER GRAND CROSSING 17 WEST ENGLEWOOD 17 AUBURN GRESHAM 18 AUBURN GRESHAM 19 AUBURN GRESHAM 19 AUBURN GRESHAM 17 AUBURN GRESHAM 17 AUBURN GRESHAM 18 AUBURN GRESHAM 19 AUBURN GRESHAM 10 AUBURN GRESHAM 10 AUBURN GRESHAM 10 AUBURN GRESHAM 11 AUB | Verified Unverified | 10/11/2017 |
| 20-19-327-018-0000 20-20-306-011-0000 20-28-319-006-0000 20-28-321-008-0000 20-28-321-008-0000 20-28-321-008-0000 20-28-312-009-0000 20-28-312-009-0000 20-28-312-009-0000 20-29-115-009-0000 20-29-115-009-0000 20-29-115-009-0000 20-29-115-009-0000 20-29-115-009-0000 20-29-115-009-0000 20-29-115-009-0000 20-29-115-009-0000 20-29-115-009-0000 20-29-115-009-0000 20-29-115-009-0000 20-29-115-009-0000 20-29-115-009-0000 20-29-115-009-0000 20-29-115-009-0000 20-29-115-009-0000 20-29-115-009-0000 20-29-115-009-0000 20-28-321-011-0000 20-28-311-000-0000 20-28-311-001-0000 20-28-311-001-0000 20-28-311-001-0000 20-28-311-001-0000 20-28-311-001-0000 20-28-311-001-0000 20-28-311-001-0000 20-28-311-001-0000 20-28-311-001-0000 20-28-311-001-0000 20-28-311-001-0000 20-28-311-001-0000 20-28-311-001-0000 20-28-311-001-0000 20-28-311-001-0000 20-28-311-001-0000 20-28-311-001-0000 20-29-129-025-0000 20-19-315-001-0000 | 2015 W 69TH ST 6723 S THROOP ST 7725 S NORMAL AVE 412 W WINNECONNA PKWY 7821 S HALSTED ST 1319 W 79TH ST 7925 S EMERALD AVE 7641 S NORMAL AVE 8039 S PARNELL AVE 8039 S PARNELL AVE 1272 W 74TH ST 6814 S ELIZABETH ST 6821 S ELIZABETH ST 1214 W 69TH ST 1641 W 69TH ST 1641 W 69TH ST 1641 W 69TH ST 1641 W 69TH ST 1719 S PELDING AVE 7719 S PEDRIA ST 7719 S PARNELL AVE 7710 S PEORIA ST 7809 S HALSTED ST 7809 S HALSTED ST 7805 S HALSTED ST 7815 S ABERDEEN ST 7619 S EGGLESTON AVE 7701 S PEGDING AVE 7711 S PEGDING AVE 7710 S PEGDING ST 7710 S PEDRIA ST 7 | Owned by City | RS-3 RT-4 B1-3 B1-2 RS-3 RT-4 B3-1 RS-3 RS-3 RS-3 RS-3 RS-3 B1-2 RT-4 M2-2 RT-4 M2-2 RT-4 M2-2 RT-4 RS-3 RS-3 RS-3 RS-3 RS-3 RS-3 RS-3 RS-3 | 17 WEST ENGLEWOOD 17 GREATER GRAND CROSSING 17 GREATER GRAND CROSSING 17 GREATER GRAND CROSSING 17 AUBURN GRESHAM 17 AUBURN GRESHAM 17 AUBURN GRESHAM 17 GREATER GRAND CROSSING 17 WEST ENGLEWOOD 17 AUBURN GRESHAM 18 AUBURN GRESHAM 19 AUBURN GRESHAM 17 AUBURN GRESHAM 17 AUBURN GRESHAM 18 AUBURN GRESHAM 19 AUBURN GRESHAM 19 AUBURN GRESHAM 10 AUBURN GRESHAM 11 AUBURN GRESHA | Verified Unverified | 10/11/2017 |
| 20-19-327-018-0000 20-20-306-011-0000 20-28-319-006-0000 20-28-321-008-0000 20-28-321-008-0000 20-28-321-008-0000 20-28-31-010-0000 20-28-31-010-0000 20-28-31-010-0000 20-29-115-009-0000 20-29-115-009-0000 20-29-115-009-0000 20-29-115-009-0000 20-29-115-009-0000 20-29-115-009-0000 20-29-115-009-0000 20-29-115-009-0000 20-29-110-0000 20-29-110-0000 20-29-110-0000 20-29-110-0000 20-29-110-0000 20-29-110-0000 20-29-110-0000 20-29-110-0000 20-29-110-0000 20-29-110-0000 20-29-110-0000 20-29-110-0000 20-29-110-0000 20-29-110-0000 20-29-110-0000 20-29-110-0000 20-29-110-0000 20-29-110-0000 20-29-110-0000 20-29-110-0000 20-29-110-0000 20-29-110-0000 20-29-110-0000 20-29-110-0000 20-29-110-0000 20-29-110-0000 20-29-110-0000 20-29-110-0000 20-29-110-0000 20-29-110-0000 20-19-110-323-009-0000 20-19-110-33-009-0000 20-19-110-33-009-0000 20-19-110-0000 | 2015 W 69TH ST 6723 S THROOP ST 7725 S NORMAL AVE 412 W WINNECONNA PKWY 7821 S HALSTED ST 1319 W 79TH ST 7925 S EMERALD AVE 7641 S NORMAL AVE 2757 S ASHLAND AVE 8039 S PARNELL AVE 1272 W 74TH ST 6827 S ELIZABETH ST 16827 S ELIZABETH ST 1641 W 69TH ST 1641 W 69TH ST 16741 S ADA ST 852 W 79TH ST 838 W 79TH ST 934 W 79TH ST 934 W 79TH ST 7719 S PIELDING AVE 7449 S ASHLAND AVE 7713 S RACINE AVE 7713 S RACINE AVE 7713 S PACINE ST 7885 S HALSTED ST 7885 S HALSTED ST 7885 S HALSTED ST 787 W 79TH ST 7737 S ABERDEEN ST 7619 S EGGLESTON AVE 7731 S FEGLING AVE 7931 S PARNELL AVE 1221 W 73RD PL 2039 W 70TH ST 2029 W 69TH ST | Owned by City | RS-3 RT-4 B1-3 B1-2 RS-3 RT-4 B3-1 RS-3 RS-3 RS-3 RS-3 B1-2 B1-2 RT-4 M2-2 B1-1 RS-3 B1-3 B1-3 B1-3 B1-3 RS-3 RS-3 RS-3 RS-3 RS-3 RS-3 RS-3 RS | 17 WEST ENGLEWOOD 17 GREATER GRAND CROSSING 17 GREATER GRAND CROSSING 17 GREATER GRAND CROSSING 17 AUBURN GRESHAM 17 AUBURN GRESHAM 17 AUBURN GRESHAM 18 GREATER GRAND CROSSING 17 WEST ENGLEWOOD 19 WEST ENGLEWOOD 17 WEST ENGLEWOOD 17 WEST ENGLEWOOD 17 WEST ENGLEWOOD 18 WEST ENGLEWOOD 19 WEST ENGLEWOOD 10 WEST ENGLEWOOD 17 WEST ENGLEWOOD 17 AUBURN GRESHAM 17 AUBURN GRESHAM 18 AUBURN GRESHAM 19 AUBURN GRESHAM 19 AUBURN GRESHAM 17 AUBURN GRESHAM 17 AUBURN GRESHAM 18 AUBURN GRESHAM 19 AUBURN GRESHAM 17 AUBURN GRESHAM 17 AUBURN GRESHAM 18 AUBURN GRESHAM 19 AUBURN GRESHAM 17 AUBURN GRESHAM 17 AUBURN GRESHAM 18 AUBURN GRESHAM 19 AUBURN GRESHAM 19 AUBURN GRESHAM 17 AUBURN GRESHAM 18 AUBURN GRESHAM 19 AUBURN GRESHAM 19 AUBURN GRESHAM 17 AUBURN GRESHAM 17 AUBURN GRESHAM 18 AUBURN GRESHAM 19 AUBURN GRESHAM 19 AUBURN GRESHAM 17 AUBURN GRESHAM 17 AUBURN GRESHAM 18 AUBURN GRESHAM 19 AUBURN GRESHAM 19 AUBURN GRESHAM 17 AUBURN GRESHAM 18 AUBURN GRESHAM 19 AUBURN GRESHAM 10 AUBURN GRESHA | Verified Unverified | 10/11/2017 |
| 20-19-327-018-0000 20-20-306-011-0000 20-28-319-006-0000 20-28-321-008-0000 20-28-321-008-0000 20-28-321-008-0000 20-28-312-009-0000 20-28-312-009-0000 20-28-312-009-0000 20-29-115-009-0000 20-29-115-009-0000 20-29-130-0000 20-20-315-010-0000 20-20-315-010-0000 20-20-315-020-0000 20-29-340-020-0000 20-29-340-020-0000 20-29-340-020-0000 20-29-318-010-0000 20-28-318-010-0000 20-28-318-010-0000 20-28-318-010-0000 20-28-318-010-0000 20-28-318-010-0000 20-28-318-010-0000 20-28-318-010-0000 20-28-318-010-0000 20-28-318-010-0000 20-28-318-010-0000 20-28-318-010-0000 20-28-318-010-0000 20-28-318-010-0000 20-28-318-010-0000 20-28-318-010-0000 20-28-318-010-0000 20-28-318-010-0000 20-28-318-010-0000 20-28-318-010-0000 20-28-318-001-0000 20-28-336-009-0000 20-19-336-009-0000 20-19-412-020-0000 20-19-413-038-0000 20-19-413-038-0000 | 2015 W 69TH ST 6723 S THROOP ST 7725 S NORMAL AVE 412 W WINNECONNA PKWY 7821 S HALSTED ST 1319 W 79TH ST 7925 S EMERALD AVE 7641 S NORMAL AVE 2757 S ASHLAND AVE 8039 S PARNELL AVE 1272 W 74TH ST 6827 S ELIZABETH ST 1214 W 69TH ST 1214 W 69TH ST 1641 W 69TH ST 1641 W 69TH ST 1641 W 69TH ST 1719 S PIELDING AVE 7449 S ASHLAND AVE 7449 S ASHLAND AVE 7713 S RACINE AVE 7713 S RACINE AVE 7713 S PARSELL ST 7825 S HALSTED ST 7825 S HALSTED ST 7827 S ABERDEEN ST 7619 S EGGLESTON AVE 7701 S PEGNIA ST 7827 S ABERDEEN ST 7619 S EGGLESTON AVE 7701 S PEGNIA ST 7827 S ABERDEEN ST 7619 S EGGLESTON AVE 7701 S PEGNIA ST 7827 S ABERDEEN ST 7619 S EGGLESTON AVE 7701 S PEGNIA ST 7827 S ABERDEEN ST 7619 S EGGLESTON AVE 7701 S PEGNIA ST 7827 S ABERDEEN ST 7619 S EGGLESTON AVE 7701 S PERMELL AVE 1221 W 73RD PL 2039 W 70TH ST 2029 W 69TH ST 6802 S HERMITAGE AVE 1716 W 69TH ST 1653 W 69TH ST | Owned by City | RS-3 RT-4 B1-3 B1-2 RS-3 RT-4 B3-1 RS-3 RS-2 RS-3 RS-3 RS-3 RS-3 B1-2 B1-2 B1-1 RS-3 B1-3 B1-3 B1-3 B1-3 B1-3 B1-3 RT-4 RT-4 RT-4 RT-4 RT-4 RS-3 RS-3 RS-3 RS-3 RS-3 RS-3 RS-3 RS-3 | 17 WEST ENGLEWOOD 17 GREATER GRAND CROSSING 17 GREATER GRAND CROSSING 17 AUBURN GRESHAM 17 AUBURN GRESHAM 17 AUBURN GRESHAM 17 AUBURN GRESHAM 17 GREATER GRAND CROSSING 17 WEST ENGLEWOOD 17 CHATHAM 17 WEST ENGLEWOOD 17 AUBURN GRESHAM 18 AUBURN GRESHAM 19 AUBURN GRESHAM 19 AUBURN GRESHAM 17 AUBURN GRESHAM 17 AUBURN GRESHAM 18 AUBURN GRESHAM 19 AUBURN GRESHAM 19 AUBURN GRESHAM 19 AUBURN GRESHAM 19 AUBURN GRESHAM 10 AUBURN GRESHAM 11 AUBURN GRE | Verified Unverified | 10/11/2017 |
| 20-19-327-018-0000 20-20-306-011-0000 20-28-319-006-0000 20-28-320-013-0000 20-28-321-008-0000 20-32-105-004-0000 20-33-101-012-0000 20-33-101-012-0000 20-33-112-018-0000 20-29-115-009-0000 20-29-129-031-0000 20-20-315-010-0000 20-20-315-010-0000 20-20-315-020-0000 20-29-310-0000 20-29-310-0000 20-29-310-0000 20-29-310-0000 20-29-310-0000 20-29-310-0000 20-29-310-0000 20-29-310-0000 20-28-318-010-0000 20-28-318-010-0000 20-28-318-010-0000 20-28-318-010-0000 20-28-318-010-0000 20-28-318-010-0000 20-28-318-010-0000 20-28-318-010-0000 20-28-318-010-0000 20-28-318-010-0000 20-28-318-010-0000 20-28-318-010-0000 20-28-318-010-0000 20-28-318-010-0000 20-29-19-025-0000 20-19-313-00000 20-29-18-012-0000 20-29-18-012-0000 20-29-19-025-0000 20-19-336-009-0000 20-19-331-009-0000 20-19-413-038-0000 20-19-412-020-0000 20-19-412-020-0000 20-19-412-00000 20-19-412-00000 20-19-412-00000 20-19-412-00000 | 2015 W 69TH ST 6723 S THROOP ST 7725 S NORMAL AVE 412 W WINNECONNA PKWY 7821 S HALSTED ST 1319 W 79TH ST 7925 S EMERALD AVE 7641 S NORMAL AVE 8039 S PARNELL AVE 1272 W 74TH ST 6827 S ELIZABETH ST 6827 S ELIZABETH ST 1641 W 69TH ST 1719 S FIELDING AVE 7713 S RACINE AVE 7719 S FIELDING AVE 7713 S RACINE AVE 7710 S PEORIA ST 7809 S HALSTED ST 7825 S HALSTED ST 7825 S HALSTED ST 7835 S HALSTED ST 7837 S ABERDEEN ST 757 W 79TH ST 7327 S ABERDEEN ST 7619 S EGGLESTON AVE 7701 S PERLING AVE 7701 S FIELDING AVE 7701 S FIELDING AVE 7701 S TIELDING AVE 7701 S FIELDING AVE 1722 W 79TH ST 1732 S ABERDEEN ST 1693 S GEGLESTON AVE 1701 S FIELDING AVE 170 | Owned by City | RS-3 RT-4 B1-3 B1-2 RS-3 RT-4 B3-1 RS-3 RS-2 RS-3 RS-3 RS-3 B1-2 B1-2 B1-2 B1-2 RT-4 RS-3 B1-3 B1-3 B1-3 B1-3 B1-3 B1-3 B1-3 B1 | 17 WEST ENGLEWOOD 17 GREATER GRAND CROSSING 17 GREATER GRAND CROSSING 17 AUBURN GRESHAM 17 AUBURN GRESHAM 17 AUBURN GRESHAM 17 GREATER GRAND CROSSING 17 WEST ENGLEWOOD 17 AUBURN GRESHAM 18 AUBURN GRESHAM 18 AUBURN GRESHAM 18 AUBURN GRESHAM 19 AUBURN GRESHAM 19 AUBURN GRESHAM 19 AUBURN GRESHAM 10 AUB | Verified Unverified | 10/11/2017 |
| 20-19-327-018-0000 20-20-306-011-0000 20-28-319-006-0000 20-28-321-008-0000 20-28-321-008-0000 20-28-321-008-0000 20-38-101-010000 20-38-101-012-0000 20-28-312-009-0000 20-39-112-018-0000 20-29-131-018-0000 20-20-315-010-0000 20-20-315-010-0000 20-20-315-00000 20-29-310-0000 20-29-310-0000 20-29-310-0000 20-29-310-0000 20-29-310-0000 20-29-310-0000 20-29-310-0000 20-29-310-0000 20-29-310-0000 20-29-310-0000 20-29-310-0000 20-29-310-0000 20-29-310-0000 20-29-310-0000 20-29-310-0000 20-29-310-0000 20-29-310-0000 20-29-310-0000 20-29-310-0000 20-33-310-0000 20-33-310-00000 20-33-310-0000 20-33-310-0000 20-33-310-00000 20-33-310-000000 20-39-310-010-0000 20-39-310-010-0000 20-39-310-010-0000 20-39-310-010-0000 20-39-310-010-0000 20-39-310-010-0000 20-39-310-010-0000 20-39-310-010-0000 20-39-310-010-0000 20-39-310-010-0000 20-39-310-010-0000 20-39-310-010-0000 20-39-310-010-0000 20-39-310-010-0000 20-39-310-010-0000 20-39-310-010-0000 20-39-310-00000 20-39-310-0000 20-39-310-0000 20-39-310-0000 20-39-310-0000 20-39-310-0000 20-39-310-0000 20-39-310-0000 20-39-310-0000 20-39-310-0000 20-39-310-0000 20-39-310-0000 20-39-310-0000 20-39-310-0000 20-39-310-0000 20-39-310-0000 20-39-310-0000 | 2015 W 69TH ST 6723 S THROOP ST 7725 S NORMAL AVE 412 W WINNECONNA PKWY 7821 S HALSTED ST 1319 W 79TH ST 7925 S EMERALD AVE 7641 S NORMAL AVE 7641 S NORMAL AVE 7257 S ASHLAND AVE 8039 S PARNELL AVE 1272 W 74TH ST 6814 S ELIZABETH ST 68214 S ELIZABETH ST 16214 W 69TH ST 1641 W 69TH ST 1641 W 69TH ST 1641 W 79TH ST 934 W 79TH ST 934 W 79TH ST 934 W 79TH ST 934 W 79TH ST 7719 S FIELDING AVE 7713 S RACINE AVE 7713 S RACINE AVE 7713 S FALSTED ST 7809 S HALSTED ST 7809 S HALSTED ST 7809 S HALSTED ST 7815 S HALSTED ST 7825 S HALSTED ST 7835 S HALSTED ST 7815 S GGLESTON AVE 7931 S PARNELL AVE 1221 W 73RD PL 1221 W 73RD PL 1222 W 69TH ST 1632 W 69TH ST 1633 W 69TH ST 1643 W 69TH ST 1643 W 69TH ST 1643 W 69TH ST 1643 W 69TH ST 1714 S RACINE AVE | Owned by City | RS-3 RT-4 B1-3 B1-2 RS-3 RT-4 B3-1 RS-3 RS-3 RS-3 RS-3 B1-2 B1-2 RT-4 M2-2 B1-1 RS-3 B1-3 B1-3 B1-3 B1-3 RS-3 RS-3 RS-3 RS-3 RS-3 RS-3 RS-3 RS | 17 WEST ENGLEWOOD 17 GREATER GRAND CROSSING 17 GREATER GRAND CROSSING 17 GREATER GRAND CROSSING 17 AUBURN GRESHAM 17 AUBURN GRESHAM 17 AUBURN GRESHAM 18 GREATER GRAND CROSSING 17 WEST ENGLEWOOD 19 WEST ENGLEWOOD 17 WEST ENGLEWOOD 17 WEST ENGLEWOOD 17 WEST ENGLEWOOD 18 WEST ENGLEWOOD 19 WEST ENGLEWOOD 19 WEST ENGLEWOOD 10 WEST ENGLEWOOD 17 AUBURN GRESHAM 17 AUBURN GRESHAM 18 AUBURN GRESHAM 19 AUBURN GRESHAM 19 AUBURN GRESHAM 17 AUBURN GRESHAM 18 AUBURN GRESHAM 19 AUBURN GRESHAM 19 AUBURN GRESHAM 17 AUBURN GRESHAM 18 AUBURN GRESHAM 19 AUBURN GRESHAM 19 AUBURN GRESHAM 17 AUBURN GRESHAM 17 AUBURN GRESHAM 18 AUBURN GRESHAM 19 AUBURN GRESHAM 19 AUBURN GRESHAM 17 AUBURN GRESHAM 18 AUBURN GRESHAM 19 AUBURN GRESHAM 19 AUBURN GRESHAM 17 AUBURN GRESHAM 18 AUBURN GRESHAM 19 AUBURN GRESHAM 19 AUBURN GRESHAM 17 AUBURN GRESHAM 18 AUBURN GRESHAM 19 AUBURN GRESHAM | Verified Unverified | 10/11/2017 |
| 20-19-327-018-0000 20-20-306-011-0000 20-28-319-006-0000 20-28-321-008-0000 20-28-321-008-0000 20-28-321-008-0000 20-31-105-004-0000 20-33-101-012-0000 20-33-101-012-0000 20-33-112-018-0000 20-29-115-009-0000 20-29-130-0000 20-29-130-0000 20-29-315-010-0000 20-29-315-020-0000 20-29-310-0000 20-29-310-0000 20-29-310-0000 20-29-310-0000 20-29-310-0000 20-29-310-0000 20-29-310-0000 20-29-310-0000 20-29-310-0000 20-29-310-0000 20-29-310-0000 20-29-310-0000 20-29-310-0000 20-29-310-0000 20-28-311-0000 20-28-311-0000 20-28-311-0000 20-28-311-0000 20-28-311-0000 20-29-310-0000 20-315-0000 20-315-00000 20-315-00000 20-315-00000 20-315-00000 20-315-00000 20-315-00000 20-315-00000 20-315-00000 20-315-00000 20-315-00000 20-315-00000 20-315-00000 20-315-00000 20-315-00000 20-315-00000 20-315-00000 20-315-00000 20-315-00000 20-315-00000 20-315-00000 20-315-00000 20-315-00000 20-315-00000 20-315-00000 20-315-00000 20-315-00000 20-315-00000 20-315-00000 20-315-000000 20-315-000000 20-315-00000 | 2015 W 69TH ST 6723 S THROOP ST 7725 S NORMAL AVE 412 W WINNECONNA PKWY 7821 S HALSTED ST 1319 W 79TH ST 7925 S EMERALD AVE 7641 S NORMAL AVE 2757 S ASHLAND AVE 8039 S PARNELL AVE 1272 W 74TH ST 6827 S ELIZABETH ST 1214 W 69TH ST 1214 W 69TH ST 1641 W 69TH ST 1641 W 69TH ST 1719 S PIELDING AVE 7713 S RACINE AVE 7713 S RACINE AVE 7713 S RACINE AVE 7713 S FARSED ST 7809 S HALSTED ST 7809 S HALSTED ST 7825 S HALSTED ST 7827 S ARRELL ST 787 S FIELDING AVE 7713 F FIELDING AVE 7713 S PEGRIA ST 7809 S HALSTED ST 7809 S HALSTED ST 7809 S HALSTED ST 7810 S PEGRIA ST 7810 S PEGRIA ST 7827 S ARREDEN ST 7619 S EGGLESTON AVE 7701 S FERDING AVE 7701 S PEGRIA ST 7619 S EGGLESTON AVE 7701 S PEGRIA ST 7619 S EGGLESTON AVE 7701 S PERMELL AVE 1221 W 73RD PL 2039 W 70TH ST 1632 S HERMITAGE AVE 1716 W 69TH ST 1633 W 69TH ST 1633 W 69TH ST 1633 W 69TH ST 1653 W 69TH ST 1653 W 69TH ST | Owned by City | RS-3 RT-4 B1-3 B1-2 RS-3 RT-4 B3-1 RS-3 RS-2 RS-3 RS-3 RS-3 RS-3 B1-2 B1-2 B1-1 RS-3 B1-3 B1-3 B1-3 B1-3 B1-3 B1-3 B1-3 B1 | 17 WEST ENGLEWOOD 17 GREATER GRAND CROSSING 17 GREATER GRAND CROSSING 17 AUBURN GRESHAM 17 AUBURN GRESHAM 17 AUBURN GRESHAM 17 AUBURN GRESHAM 17 GREATER GRAND CROSSING 17 WEST ENGLEWOOD 17 CHATHAM 17 WEST ENGLEWOOD 17 AUBURN GRESHAM 17 ENGLEWOOD 17 GREATER GRAND CROSSING 17 GREATER GRAND CROSSING 17 GREATER GRAND CROSSING 17 GREATER GRAND CROSSING 17 CHATHAM 17 WEST ENGLEWOOD | Verified Unverified | 10/11/2017 |
| 20-19-327-018-0000 20-20-306-011-0000 20-28-319-006-0000 20-28-320-013-0000 20-28-321-008-0000 20-32-105-004-0000 20-33-101-012-0000 20-33-101-012-0000 20-33-112-018-0000 20-29-115-009-0000 20-29-115-009-0000 20-20-315-010-0000 20-20-315-010-0000 20-20-315-020-0000 20-29-310-0000 20-29-310-0000 20-29-310-0000 20-29-310-0000 20-29-310-0000 20-29-310-0000 20-29-310-0000 20-29-310-0000 20-29-310-0000 20-29-310-0000 20-29-310-0000 20-29-310-0000 20-29-310-0000 20-29-310-0000 20-29-310-0000 20-29-310-0000 20-29-310-0000 20-29-310-0000 20-39-310-0000 20-39-310-0000 20-39-310-0000 20-39-310-0000 20-39-310-0000 20-39-310-0000 20-39-310-0000 20-39-310-0000 20-39-310-0000 20-39-310-0000 20-39-310-0000 20-39-310-0000 20-39-310-0000 20-39-310-0000 20-39-310-0000 20-39-310-0000 20-39-310-0000 20-39-310-0000 20-39-310-0000 20-39-310-0000 20-39-310-0000 20-39-310-0000 20-39-310-0000 20-39-310-0000 20-39-310-0000 20-39-310-0000 20-39-310-0000 20-39-310-0000 20-39-310-0000 20-39-310-0000 20-39-310-0000 20-39-310-0000 20-39-310-0000 20-39-310-0000 20-39-310-0000 20-39-310-0000 20-39-310-0000 20-39-310-0000 20-39-310-0000 20-39-310-0000 20-39-310-0000 | 2015 W 69TH ST 6723 S THROOP ST 7725 S NORMAL AVE 412 W WINNECONNA PKWY 7821 S HALSTED ST 1319 W 79TH ST 7925 S EMERALD AVE 7641 S NORMAL AVE 8039 S PARNELL AVE 1272 W 74TH ST 6827 S ELIZABETH ST 6827 S ELIZABETH ST 1641 W 69TH ST 1719 S FIELDING AVE 7713 S ARCINE AVE 7719 S FIELDING AVE 7713 S RACINE AVE 7710 S PEORIA ST 7809 S HALSTED ST 7825 S HALSTED ST 7825 S HALSTED ST 7835 S HALSTED ST 7845 S HALSTED ST 7876 S FIELDING AVE 7710 S PEORIA ST 7890 S HALSTED ST 7876 S FIELDING AVE 7717 S PEORIA ST 7890 S HALSTED ST 7876 S FIELDING AVE 7717 S PEORIA ST 7890 S HALSTED ST 7878 S FIELDING AVE 7718 S PEORIA ST 7890 S HALSTED ST 7878 S FIELDING AVE 7719 S FIELDING AVE 7719 S FIELDING AVE 7711 S PERMELL AVE 1221 W 73RD PL 1229 W 69TH ST 1663 W 69TH ST 1663 W 69TH ST 1663 W 69TH ST 17714 S RACINE AVE 1045 W 79TH ST | Owned by City | RS-3 RT-4 B1-3 B1-2 RS-3 RT-4 B3-1 RS-3 RS-2 RS-3 RS-3 RS-3 RS-3 B1-2 B1-2 B1-1 RS-3 B1-3 B1-3 B1-3 B1-3 B1-3 B1-3 RT-4 RT-4 RT-4 RT-4 RS-3 RS-3 RS-3 RS-3 RS-3 RS-3 RS-3 RS-3 | 17 WEST ENGLEWOOD 17 GREATER GRAND CROSSING 17 GREATER GRAND CROSSING 17 GREATER GRAND CROSSING 17 AUBURN GRESHAM 17 AUBURN GRESHAM 17 AUBURN GRESHAM 17 GREATER GRAND CROSSING 17 WEST ENGLEWOOD 17 AUBURN GRESHAM 17 WEST ENGLEWOOD 17 AUBURN GRESHAM 18 WEST ENGLEWOOD 17 AUBURN GRESHAM | Verified Unverified | 10/11/2017 |
| 20-19-327-018-0000 20-20-306-011-0000 20-28-319-006-0000 20-28-321-008-0000 20-28-321-008-0000 20-28-321-008-0000 20-31-105-004-0000 20-33-101-012-0000 20-28-312-009-0000 20-29-131-018-0000 20-29-131-018-0000 20-29-131-018-0000 20-29-131-018-0000 20-29-131-018-0000 20-29-131-020-0000 20-29-130-0000 20-29-130-0000 20-29-130-0000 20-29-130-0000 20-29-130-0000 20-29-130-0000 20-29-130-0000 20-29-130-0000 20-29-130-0000 20-29-130-0000 20-29-130-0000 20-29-130-0000 20-28-321-0000 20-28-321-010-0000 20-28-321-010-0000 20-28-321-010-0000 20-28-321-010-0000 20-28-331-0000 20-28-331-0000 20-39-109-0000 20-39-109-0000 20-39-109-0000 20-39-109-0000 20-39-109-0000 20-39-109-0000 20-39-109-0000 20-19-323-009-0000 20-19-323-009-0000 20-19-412-020-0000 20-19-412-020-0000 20-19-422-003-0000 20-19-422-003-0000 20-19-422-003-0000 20-19-425-041-0000 20-29-318-040-0000 20-29-318-040-0000 20-29-318-040-0000 20-29-318-040-0000 | 2015 W 69TH ST 6723 S THROOP ST 7725 S NORMAL AVE 412 W WINNECONNA PKWY 7821 S HALSTED ST 1319 W 79TH ST 7925 S EMERALD AVE 7641 S NORMAL AVE 7641 S NORMAL AVE 7257 S ASHLAND AVE 8039 S PARNELL AVE 1272 W 74TH ST 6814 S ELIZABETH ST 16214 W 69TH ST 1641 W 69TH ST 1641 W 69TH ST 1641 W 79TH ST 334 W 79TH ST 334 W 79TH ST 334 W 79TH ST 7719 S PIELDING AVE 7713 S RACINE AVE 7713 S RACINE AVE 7713 S FALISTED ST 7809 S HALSTED ST 7809 S HALSTED ST 7809 S HALSTED ST 7815 S HALSTED ST 7825 S HALSTED ST 7825 S HALSTED ST 7835 S HALSTED ST 7836 S PARSELDING AVE 7931 S PARNELL AVE 1221 W 73RD PL 1229 W 69TH ST 1632 S PERMITLAGE 1643 W 69TH ST | Owned by City | RS-3 RT-4 B1-3 B1-2 RS-3 RS-4 B3-1 RS-3 RS-2 RS-3 RS-3 RS-3 B1-2 B1-2 B1-2 B1-2 B1-1 BS-3 B1-3 B1-3 B1-3 B1-3 B1-3 B1-3 B1-3 B1 | 17 WEST ENGLEWOOD 17 GREATER GRAND CROSSING 17 GREATER GRAND CROSSING 17 GREATER GRAND CROSSING 17 AUBURN GRESHAM 17 AUBURN GRESHAM 17 AUBURN GRESHAM 18 GREATER GRAND CROSSING 17 WEST ENGLEWOOD 17 AUBURN GRESHAM 17 WEST ENGLEWOOD 17 AUBURN GRESHAM 17 WEST ENGLEWOOD 17 WEST ENGLEWOOD 17 AUBURN GRESHAM 17 WEST ENGLEWOOD 17 AUBURN GRESHAM 17 WEST ENGLEWOOD 17 AUBURN GRESHAM 17 GREATER GRAND CROSSING | Verified Unverified | 10/11/2017 |
| 20-19-327-018-0000 20-20-306-011-0000 20-28-319-006-0000 20-28-320-013-0000 20-28-321-008-0000 20-32-105-004-0000 20-33-101-012-0000 20-33-101-012-0000 20-33-112-018-0000 20-29-115-009-0000 20-29-115-009-0000 20-20-315-010-0000 20-20-315-010-0000 20-20-315-010-0000 20-20-315-020-0000 20-29-310-0000 20-29-310-0000 20-29-310-0000 20-29-420-0000 20-29-420-0000 20-29-421-017-0000 20-28-312-001-0000 20-28-312-001-0000 20-28-312-001-0000 20-28-313-0000 20-28-318-010-0000 20-28-318-010-0000 20-28-318-010-0000 20-28-318-010-0000 20-28-318-010-0000 20-28-318-010-0000 20-29-19-025-0000 20-19-318-00000 20-29-19-025-0000 20-19-318-00000 20-29-318-010-0000 20-29-318-010-0000 20-29-318-010-0000 20-39-318-00000 20-39-318-000000 20-19-413-038-0000 20-19-412-020-0000 20-19-413-038-0000 20-19-412-020-0000 20-19-412-00000 20-19-412-00000 20-19-412-00000 20-19-425-001000 20-19-425-001000 20-19-425-0010000 20-19-425-0010000 20-19-425-00100000 20-19-425-00100000 20-19-425-0010000000000000000000000000000000000 | 2015 W 69TH ST 6723 S THROOP ST 7725 S NORMAL AVE 412 W WINNECONNA PKWY 7821 S HALSTED ST 1319 W 79TH ST 7925 S EMERALD AVE 7641 S NORMAL AVE 8039 S PARNELL AVE 1272 W 74TH ST 6827 S ELIZABETH ST 6827 S ELIZABETH ST 1641 W 69TH ST 1719 S FIELDING AVE 7713 S ARCINE AVE 7719 S FIELDING AVE 7713 S RACINE AVE 7710 S PEORIA ST 7809 S HALSTED ST 7825 S HALSTED ST 7825 S HALSTED ST 7835 S HALSTED ST 7845 S HALSTED ST 7876 S FIELDING AVE 7710 S PEORIA ST 7890 S HALSTED ST 7876 S FIELDING AVE 7717 S PEORIA ST 7890 S HALSTED ST 7876 S FIELDING AVE 7717 S PEORIA ST 7890 S HALSTED ST 7878 S FIELDING AVE 7718 S PEORIA ST 7890 S HALSTED ST 7878 S FIELDING AVE 7719 S FIELDING AVE 7719 S FIELDING AVE 7711 S PERMELL AVE 1221 W 73RD PL 1229 W 69TH ST 1663 W 69TH ST 1663 W 69TH ST 1663 W 69TH ST 17714 S RACINE AVE 1045 W 79TH ST | Owned by City | RS-3 RT-4 B1-3 B1-2 RS-3 RT-4 B3-1 RS-3 RS-2 RS-3 RS-3 RS-3 RS-3 B1-2 B1-2 B1-1 RS-3 B1-3 B1-3 B1-3 B1-3 B1-3 B1-3 RT-4 RT-4 RT-4 RT-4 RS-3 RS-3 RS-3 RS-3 RS-3 RS-3 RS-3 RS-3 | 17 WEST ENGLEWOOD 17 GREATER GRAND CROSSING 17 GREATER GRAND CROSSING 17 GREATER GRAND CROSSING 17 AUBURN GRESHAM 17 AUBURN GRESHAM 17 AUBURN GRESHAM 17 GREATER GRAND CROSSING 17 WEST ENGLEWOOD 17 AUBURN GRESHAM 17 WEST ENGLEWOOD 17 AUBURN GRESHAM 18 WEST ENGLEWOOD 17 AUBURN GRESHAM | Verified Unverified | 10/11/2017 |

| 20-33-112-040-0000 | 508 W 81ST ST | Owned by City - | RS-3 | 17 CHATHAM | Verified | 11/10/2005 - |
|------------------------------------------|---------------------------------------------|------------------------------------|--------------|------------------------------------------------|----------------------------------|--------------|
| 20-28-332-019-0000 | 7820 S STEWART AVE | Owned by City - | RT-4 | 17 GREATER GRAND CROSSING | Verified | 10/23/2013 - |
| 20-33-102-046-0000 | 651 W 79TH ST | Owned by City - | B1-2 | 17 AUBURN GRESHAM | Verified | 4/23/2002 - |
| 20-28-318-008-0000 20-29-132-058-0000 | 7715 S FIELDING AVE 7416 S RACINE AVE | Owned by City - Owned by City - | RT-4 B1-1 | 17 GREATER GRAND CROSSING 17 WEST ENGLEWOOD | Unverified Unverified | - |
| 20-29-421-022-0000 | 7730 S PEORIA ST | Owned by City - | RS-3 | 17 AUBURN GRESHAM | Unverified | |
| 20-28-318-019-0000 | 7743 S FIELDING AVE | Owned by City - | RT-4 | 17 GREATER GRAND CROSSING | Unverified | _ |
| 20-28-318-027-0000 | 7720 S NORMAL AVE | Owned by City - | RT-4 | 17 GREATER GRAND CROSSING | Unverified | |
| 20-28-318-029-0000 | 7724 S NORMAL AVE | Owned by City - | RT-4 | 17 GREATER GRAND CROSSING | Unverified | |
| 20-28-319-016-0000 | 7759 S NORMAL AVE | Owned by City - | RT-4 | 17 GREATER GRAND CROSSING | Unverified | |
| 20-28-320-014-0000 | 418 W WINNECONNA PKWY | Owned by City - | RT-4 | 17 GREATER GRAND CROSSING | Unverified | |
| 20-28-321-005-0000 | 7811 S HALSTED ST | Owned by City - | B1-3 | 17 AUBURN GRESHAM | Verified | 2/11/1987 - |
| 20-28-321-006-0000 20-32-104-007-0000 | 7813 S HALSTED ST | Owned by City - | B1-3 | 17 AUBURN GRESHAM | Unverified Verified | |
| 20-32-104-007-0000 | 1341 W 79TH ST 1335 W 79TH ST | Owned by City - Owned by City - | B1-2 B1-2 | 17 AUBURN GRESHAM 17 AUBURN GRESHAM | Unverified | 5/18/1999 - |
| 20-32-106-002-0000 | 1253 W 79TH ST | Owned by City - | B1-1 | 17 AUBURN GRESHAM | Unverified | |
| 20-32-106-004-0000 | 1245 W 79TH ST | Owned by City - | B1-1 | 17 AUBURN GRESHAM | Unverified | _ |
| 20-28-321-014-0000 | 7847 S HALSTED ST | Owned by City - | B1-3 | 17 AUBURN GRESHAM | Unverified | |
| 20-29-216-005-0000 | 7315 S RACINE AVE | Owned by City - | B1-1 | 17 ENGLEWOOD | Unverified | |
| 20-33-101-025-0000 | 7914 S UNION AVE | Owned by City - | RS-3 | 17 AUBURN GRESHAM | Unverified | = - |
| 20-28-318-006-0000 | 7711 S FIELDING AVE | Owned by City - | RT-4 | 17 GREATER GRAND CROSSING | Unverified | |
| 20-29-129-030-0000 | 1274 W 74TH ST | Owned by City - | RS-2 | 17 WEST ENGLEWOOD | Unverified | |
| 20-19-424-033-0000 | 7020 S WINCHESTER AVE | Owned by City - | RS-3 | 17 WEST ENGLEWOOD | Verified | 2/24/2017 - |
| 20-20-315-027-0000 | 6818 S RACINE AVE | Owned by City - | B1-1 | 17 WEST ENGLEWOOD | Unverified | |
| 20-20-315-002-0000 20-29-219-031-0000 | 6807 S ELIZABETH ST 7348 S MORGAN ST | Owned by City - Owned by City - | RS-3 RS-3 | 17 WEST ENGLEWOOD 17 ENGLEWOOD | Unverified Unverified | - |
| 20-29-219-034-0000 | 7356 S MORGAN ST | Owned by City - | RS-3 | 17 ENGLEWOOD 17 ENGLEWOOD | | |
| 20-29-306-016-0000 | 7645 S BISHOP ST | Owned by City - | RS-3 | 17 AUBURN GRESHAM | Verified | 10/5/2017 - |
| 20-29-430-029-0000 | 846 W 79TH ST | Owned by City - | B1-2 | 17 AUBURN GRESHAM | Unverified | |
| 20-20-314-028-0000 | 6820 S ELIZABETH ST | Owned by City - | RS-3 | 17 WEST ENGLEWOOD | Unverified | _ |
| 20-19-411-043-0000 | 1806 W 69TH ST | Owned by City - | RS-3 | 17 WEST ENGLEWOOD | Unverified | |
| 20-28-318-015-0000 | 7735 S FIELDING AVE | Owned by City - | RT-4 | 17 GREATER GRAND CROSSING | Unverified | |
| 20-28-318-016-0000 | 7737 S FIELDING AVE | Owned by City - | RT-4 | 17 GREATER GRAND CROSSING | Unverified | |
| 20-28-318-017-0000 | 7739 S FIELDING AVE | Owned by City - | RT-4 | 17 GREATER GRAND CROSSING | Unverified | |
| 20-29-422-032-0000 | 7752 S GREEN ST | Owned by City - | RS-3 | 17 AUBURN GRESHAM | Unverified | |
| 20-28-319-008-0000 | 7735 S NORMAL AVE | Owned by City - | RT-4 | 17 GREATER GRAND CROSSING | Unverified | |
| 20-28-320-015-0000 | 426 W WINNECONNA PKWY | Owned by City - | RT-4 | 17 GREATER GRAND CROSSING | Unverified | |
| 20-32-105-002-0000 | 1317 W 79TH ST | Owned by City - | B1-2 | 17 AUBURN GRESHAM | Unverified | - |
| 20-29-216-004-0000 | 7309 S RACINE AVE | Owned by City - | RS-3 | 17 ENGLEWOOD | Unverified | - |
| 20-29-216-006-0000 | 7317 S RACINE AVE | Owned by City - | B1-1 RS-2 | 17 ENGLEWOOD 17 WEST ENGLEWOOD | Unverified Unverified | - |
| 20-30-207-008-0000 20-33-112-014-0000 | 7123 S MARSHFIELD AVE 8025 S PARNELL AVE | Owned by City - Owned by City - | RS-2 RS-3 | 17 CHATHAM | Unverified | |
| 20-33-112-014-0000 | 514 W 81ST ST | Owned by City - | RS-3 | 17 CHATHAM | Unverified | |
| 20-28-318-002-0000 | 7703 S FIELDING AVE | Owned by City - | RT-4 | 17 GREATER GRAND CROSSING | Unverified | _ |
| 20-28-318-005-0000 | 7709 S FIELDING AVE | Owned by City - | RT-4 | 17 GREATER GRAND CROSSING | Unverified | |
| 20-29-401-003-0000 | 7507 S MAY ST | Owned by City - | RS-3 | 17 AUBURN GRESHAM | Unverified | - |
| 20-19-408-031-0000 | 6834 S WINCHESTER AVE | Owned by City - | RS-3 | 17 WEST ENGLEWOOD | Unverified | = - |
| 20-19-410-008-0000 | 6819 S WOLCOTT AVE | Owned by City - | RS-3 | 17 WEST ENGLEWOOD | Unverified | |
| 20-20-314-014-0000 | 6837 S THROOP ST | Owned by City - | RS-3 | 17 WEST ENGLEWOOD | Unverified | |
| 20-19-425-013-0000 | 7031 S WINCHESTER AVE | Owned by City - | RS-3 | 17 WEST ENGLEWOOD | Unverified | |
| 20-29-316-021-0000 | 7718 S RACINE AVE | Owned by City - | B1-1 | 17 AUBURN GRESHAM | Unverified | |
| 20-29-318-035-0000 | 1462 W 79TH ST | Owned by City - | B1-2 | 17 AUBURN GRESHAM | Unverified | - |
| 20-20-310-029-0000 | 6826 S BISHOP ST | Owned by City - | RS-3 | 17 WEST ENGLEWOOD | Unverified | - |
| 20-19-426-025-0000 20-19-418-005-0000 | 7000 S HONORE ST 1849 W 69TH ST | Owned by City - Owned by City - | RS-3 RS-3 | 17 WEST ENGLEWOOD 17 WEST ENGLEWOOD | Unverified Unverified | |
| 20-19-421-008-0000 | 1707 W 69TH ST | Owned by City - | RS-3 | 17 WEST ENGLEWOOD | Unverified | |
| 20-28-318-012-0000 | 7733 S FIELDING AVE | Owned by City - | RT-4 | 17 GREATER GRAND CROSSING | Partially Verified | _ |
| 20-19-430-046-0000 | 1644 W 71ST ST | Owned by City - | RS-3 | 17 WEST ENGLEWOOD | Unverified | |
| 20-20-327-012-0000 | 7031 S BISHOP ST | Owned by City - | RS-3 | 17 WEST ENGLEWOOD | Unverified | |
| 20-28-318-007-0000 | 7713 S FIELDING AVE | Owned by City - | RT-4 | 17 GREATER GRAND CROSSING | Partially Verified | |
| 20-19-411-040-0000 | 1816 W 69TH ST | Owned by City - | RS-3 | 17 WEST ENGLEWOOD | Unverified | |
| 20-19-410-041-0000 | 1846 W 69TH ST | Owned by City - | RS-3 | 17 WEST ENGLEWOOD | Unverified | |
| 20-20-305-016-0000 | 6731 S ADA ST | Owned by City - | RS-3 | 17 WEST ENGLEWOOD | Partially Verified | - |
| 20-30-203-029-0000 | 6930 S WOLCOTT AVE 7159 S HONORE ST | Owned by City - Owned by City - | RS-3 RS-2 | 17 WEST ENGLEWOOD 17 WEST ENGLEWOOD | Unverified Unverified | - |
| 20-19-412-042-0000 | 1742 W 69TH ST | Owned by City - | RS-3 | 17 WEST ENGLEWOOD | Partially Verified | |
| 20-19-417-008-0000 | 6923 S WINCHESTER AVE | Owned by City - | RS-3 | 17 WEST ENGLEWOOD | Unverified | _ |
| 20-19-408-041-0000 | 1936 W 69TH ST | Owned by City - | RS-3 | 17 WEST ENGLEWOOD | Unverified | |
| 20-19-422-019-0000 | 6937 S PAULINA ST | Owned by City - | RS-3 | 17 WEST ENGLEWOOD | Partially Verified | |
| 20-20-304-029-0000 | 6718 S ADA ST | Owned by City - | RS-3 | 17 WEST ENGLEWOOD | Partially Verified | |
| 20-19-422-037-0000 | 6934 S MARSHFIELD AVE | Owned by City - | RS-3 | 17 WEST ENGLEWOOD | Partially Verified | |
| 20-30-215-019-0000 | 7245 S MARSHFIELD AVE | Owned by City - | RS-2 | 17 WEST ENGLEWOOD | Unverified | - |
| 20-19-421-039-0000 | 6942 S PAULINA ST | Owned by City - | RS-3 | 17 WEST ENGLEWOOD | Unverified | |
| 20-19-419-033-0000 | 6922 S WOOD ST 7530 S HALSTED ST | Owned by City - Owned by City - | RS-3 B1-2 | 17 WEST ENGLEWOOD 17 AUBURN GRESHAM | Unverified Unverified | - |
| 20-29-407-026-0000 20-30-205-037-0000 | 7530 S HALSTED ST 7132 S PAULINA ST | Owned by City - Owned by City - | RS-2 | 17 AUBURN GRESHAM 17 WEST ENGLEWOOD | Unverified | - |
| 20-29-218-026-0000 | 7302 S CARPENTER ST | Owned by City - | RS-2 RS-3 | 17 ENGLEWOOD | Unverified | |
| 20-20-324-004-0000 | 7009 S ASHLAND AVE | Owned by City - | RS-2 | 17 WEST ENGLEWOOD | Partially Verified | |
| 20-28-414-024-0000 | 7740 S VINCENNES AVE | Owned by City - | C1-2 | 17 GREATER GRAND CROSSING | Unverified | |
| 20-28-318-042-0000 | 7706 S NORMAL AVE | Owned by City - | RT-4 | 17 GREATER GRAND CROSSING | Partially Verified | |
| 19-24-424-001-0000 | 7001 S TALMAN AVE | Owned by City - | RS-3 | 17 CHICAGO LAWN | Unverified | |
| 20-19-417-007-0000 | 6921 S WINCHESTER AVE | Owned by City - | RS-3 | 17 WEST ENGLEWOOD | Unverified | |
| 20-20-208-006-0000 | 6414 S RACINE AVE | Owned by City - | POS-1 | 17 WEST ENGLEWOOD | Partially Verified | |
| 20-20-305-030-0000 | 6726 S THROOP ST | Owned by City - | RS-3 | 17 WEST ENGLEWOOD | Unverified | |
| 20-33-112-033-0000 | 502 W 81ST ST | Owned by City - | RS-3 | 17 CHATHAM | Partially Verified | - |
| 20-19-430-032-0000 20-29-216-013-0000 | 7028 S MARSHFIELD AVE 7333 S RACINE AVE | Owned by City - Owned by City - | RS-3 B1-1 | 17 WEST ENGLEWOOD 17 ENGLEWOOD | Unverified Unverified | |
| 20-29-216-013-0000 | 7114 S MARSHFIELD AVE | Owned by City - | RS-2 | 17 WEST ENGLEWOOD | Unverified | |
| 20-29-132-059-0000 | 7418 S RACINE AVE | Owned by City - | B1-1 | 17 WEST ENGLEWOOD | Unverified | |
| 20-32-201-001-0000 | 1123 W 79TH ST | Owned by City - | B1-2 | 17 AUBURN GRESHAM | Unverified | |
| 20-19-418-004-0000 | 1851 W 69TH ST | Owned by City - | RS-3 | 17 WEST ENGLEWOOD | Unverified | - |
| 20-19-336-037-0000 | 2024 W 70TH PL | Owned by City - | RS-2 | 17 WEST ENGLEWOOD | Unverified | - |
| 20-29-415-023-0000 | 7620 S HALSTED ST | Owned by City - | B1-2 | 17 AUBURN GRESHAM | Unverified | - |
| 20-19-412-043-0000 | 1740 W 69TH ST | Owned by City - | RS-3 | 17 WEST ENGLEWOOD | Unverified | - |
| 20-33-104-018-0000 | 7926 S PARNELL AVE | Owned by City - | RS-3 | 17 CHATHAM | Partially Verified | - |
| 20-29-126-024-0000 | 1450 W 74TH ST | Owned by City - | RS-2 | 17 WEST ENGLEWOOD | Unverified | - |
| 20-20-313-020-0000 | 6802 S THROOP ST | Owned by City - | RS-3 | 17 WEST ENGLEWOOD | Partially Verified | - |
| 20-20-315-030-0000 20-19-408-038-0000 | 6826 S RACINE AVE 1942 W 69TH ST | Owned by City - Owned by City - | B1-1 RS-3 | 17 WEST ENGLEWOOD 17 WEST ENGLEWOOD | Partially Verified Unverified | - |
| 20-19-408-038-0000 | 7800 S MAY ST | Owned by City - | RS-3 | 17 AUBURN GRESHAM | Partially Verified | |
| 20-19-422-006-0000 | 1645 W 69TH ST | Owned by City - | RS-3 | 17 WEST ENGLEWOOD | Unverified | - |
| | | | | | | |
| | | | | | | |

| 20-28-414-023-0000 20-19-301-041-0000 | | | | | | | |
|----------------------------------------------------------------------------------------------------------------------------------------------------------------------------------------------------------------------------------------------------------------------------------------------------------------------------------------------------------------------------------------------------------------------------------------------------------------------------------------------------------------------------------------------------------------------------------------------------------------------------------------------------------------------------------------------------------------------------------------------------------------------------------------------------------------------------------------------------------------------------------------------------------------------------------------------------------------------------------------------------------------------------------------------------------------------------------------------------------------------------------------------------------------------------------------------------------------------------------------------------------------------------------------------------------------------------------------------------------------------------------------------------------------------------------------------------------------------------------------------------------------------------------------------------------------------------------------------------------------------------------------------------------------------------------------------------------------------------------------------------------------------------------------------------------------------------------------------------------------------------------------------|--------------------------------------------------------------------------------------------------------------------------------------------------------------------------------------------------------------------------------------------------------------------------------------------------------------------------------------------------------------------------------------------------------------------------------------------------------------------------------------------------------------------------------------------------------------------------------------------------------------------------------------------------------------------------------------------------------------------------------------------------------------------------------------------------------------------------------------------------------------------------------------------------------------------------------------------------------------------------------------------------------------------------------------------------------------------------------------------------------------------------------------------------------------------------------------------------------------------------------------------------------------------------------------------------------------------------------------------------------------------------------------------------------------------------------------------------------------------------------------------------------------------------------------------------------------------------------------------------------------------------------------------------------------------------------------------------------------------------------------------------------------------------------------------------------------------------------------------------------------------------------------------------------------------------------------------------------------------------------------------------------------------------------------------------------------------------------------------------------------------------------|--------------------------------------------------------------------------------------------------------------------------------------------------------------------------------------------------------------------------------------------------------------------------------------------------------------------------------------------------------------------------------------------------------------------------------------------------------------------------------------------------------------------------------------------------------------------------------------------------------------------------------------------------------------------------------------------------------------------------------------------------------------------------------------------------------------------------------------------------------------------------------------------------------------------------------------------------------------------------------------------------------------------------------------------------------------------------------------------------------------------------------------------------------------------------------------------------------------------------------------------------------------------------------------------------------------------------------------------------------------------------------------------------------------------------------------------------------------------------------------------------------------------------------------------------------------------------------------------------------------------------------------------------------------------------------------------------------------------------------------------------------------------------------------------------------------------------------------------------------------------------------------------------------------------------------------------------------------------------------------------------------------------------------------------------------------------------------------------------------------------------------|--------------------------------------------------------------------------------------------------------------------------------------------------------------|----------------------------------------------------------------------------------------------------------------------------------------------------------------------------------------------------------------------------------------------------------------------------------------------------------------------------------------------------------------------------------------------------------------------------------------------------------------------------------------------------------------------------------------------------------------------------------------------------------------------------------------------------------------------------------------------------------------------------------------------------------------------------------------------------------------------------------------------------------------------------------------------------------------------------------------------------------------------------------------------------------------------------------------------------------------------------------------------------------------------------------------------------------------------------------------------------------------------------------------------------------------------------------------------------------------------------------------------------------------------------------------------------------------------------------------------------------------------|----------------------------------------------------------------------------------------------------------------------------------------------------------------------------------------------------------------------------------------------------------------------------------------------------------------------------------------------------------------------------------------------------------------------------------------------------------------------------------------------------------------------------------------------------------------------------------------------------------------------------------------------------------------------------------------------------------------------------------------------------------------------------------------------------------------------------------------------------------------------------------------------------------------------------------------------------------------------------------------------------------------------------------------------------------------------------------------------------------------------------------------------------------------------------------------------------------------------------------------------------------------------------------------------------------------------------------------------------------------------------------------------------------------------------------------------------------------------------------------------------------------------------------------------------------------------------------------------------------------------------------------------------------------------------------------------------------------------------------------------------------------------------------------------------------------------------------------------------------------------------------------------------------------------------------------------------------------------------------------------------------------------------------------------------------------------------------------------------------------------------------------------------------------------------------------------------------------------------------------------------------------------------------------------------------------------------------------------------------------------------------------------------------------------------------------------------------------------------------|-----------------------------------------|---|
| 20-19-301-041-0000 | 7738 S VINCENNES AVE | Owned by City - | C1-2 | 17 GREATER GRAND CROSSING | Unverified | - | |
| | 6754 S OAKLEY AVE | Owned by City - | RS-2 | 17 CHICAGO LAWN | Unverified | - | |
| 20-19-411-037-0000 | 1824 W 69TH ST | Owned by City - | RS-3 | 17 WEST ENGLEWOOD | Unverified | - | |
| 20-29-216-008-0000 20-20-315-024-0000 | 7321 S RACINE AVE 6810 S RACINE AVE | Owned by City - Owned by City - | B1-1 RS-3 | 17 ENGLEWOOD 17 WEST ENGLEWOOD | Unverified Unverified | - | |
| 20-30-432-037-0000 | 1736 W 79TH ST | Owned by City - | B1-1 | 17 AUBURN GRESHAM | Partially Verified | - | |
| 20-30-215-018-0000 | 7243 S MARSHFIELD AVE | Owned by City - | RS-2 | 17 WEST ENGLEWOOD | Unverified | - | |
| 20-32-104-008-0000 | 1339 W 79TH ST | Owned by City - | B1-2 | 17 AUBURN GRESHAM | Unverified | - | |
| 20-29-216-011-0000 | 7329 S RACINE AVE | Owned by City - | B1-1 | 17 ENGLEWOOD | Unverified | - | - |
| 20-19-422-010-0000 | 6915 S PAULINA ST | Owned by City - | RS-3 | 17 WEST ENGLEWOOD | Partially Verified | - | |
| 20-33-112-047-0000 20-20-306-037-0000 | 511 W 80TH ST 6744 S ELIZABETH ST | Owned by City - Owned by City - | RS-3 RS-3 | 17 CHATHAM 17 WEST ENGLEWOOD | Unverified Unverified | - | |
| 20-19-422-041-0000 | 6942 S MARSHFIELD AVE | Owned by City - | RS-3 | 17 WEST ENGLEWOOD | Unverified | = . | |
| 20-32-106-003-0000 | 1247 W 79TH ST | Owned by City - | B1-1 | 17 AUBURN GRESHAM | Unverified | - | |
| 20-33-112-039-0000 | 506 W 81ST ST | Owned by City - | RS-3 | 17 CHATHAM | Partially Verified | - | |
| 20-19-422-005-0000 | 1647 W 69TH ST | Owned by City - | RS-3 | 17 WEST ENGLEWOOD | Unverified | - | - |
| 20-19-416-014-0000 | 6957 S DAMEN AVE | Owned by City - | RS-3 | 17 WEST ENGLEWOOD | Unverified | - | |
| 20-33-112-041-0000 20-29-132-050-0000 | 510 W 81ST ST 1220 W 74TH PL | Owned by City - Owned by City - | RS-3 RS-2 | 17 CHATHAM 17 WEST ENGLEWOOD | Partially Verified Unverified | _ | |
| 20-28-318-028-0000 | 7722 S NORMAL AVE | Owned by City - | RT-4 | 17 GREATER GRAND CROSSING | Partially Verified | = . | |
| 20-33-105-009-0000 | 7921 S PARNELL AVE | Owned by City - | RS-3 | 17 CHATHAM | Unverified | - | |
| 20-20-310-018-0000 | 6843 S LAFLIN ST | Owned by City - | RS-3 | 17 WEST ENGLEWOOD | Partially Verified | - | |
| 20-33-115-008-0000 | 8023 S VINCENNES AVE | Owned by City - | RS-3 | 17 CHATHAM | Partially Verified | - | |
| 20-19-326-004-0000 20-19-430-039-0000 | 2116 W 69TH PL 1648 W 71ST ST | Owned by City - Owned by City - | RS-2 RS-3 | 17 WEST ENGLEWOOD 17 WEST ENGLEWOOD | Unverified Unverified | _ | |
| 20-20-306-012-0000 | 6726 S THROOP ST | Owned by City - | RS-3 | 17 WEST ENGLEWOOD | Partially Verified | - · · · · · · · · · · · · · · · · · · · | |
| 20-29-220-006-0000 | 7315 S MORGAN ST | Owned by City - | RS-3 | 17 ENGLEWOOD | Unverified | - | |
| 20-19-418-007-0000 | 1843 W 69TH ST | Owned by City - | RS-3 | 17 WEST ENGLEWOOD | Unverified | = | |
| 20-33-111-004-0000 | 537 W 80TH ST | Owned by City - | RS-3 | 17 CHATHAM | Unverified | - | |
| 20-29-220-007-0000 | 7319 S MORGAN ST | Owned by City - | RS-3 | 17 ENGLEWOOD | Unverified | - | |
| 20-33-112-010-0000 20-20-326-041-0000 | 8017 S PARNELL AVE 1440 W 71ST ST | Owned by City - Owned by City - | RS-3 RS-3 | 17 CHATHAM 17 WEST ENGLEWOOD | Unverified Partially Verified | - | |
| 20-30-209-015-0000 | 7237 S WINCHESTER AVE | Owned by City - | RS-2 | 17 WEST ENGLEWOOD 17 WEST ENGLEWOOD | Unverified | | |
| 20-20-312-024-0000 | 6812 S ADA ST | Owned by City - | RS-3 | 17 WEST ENGLEWOOD | Unverified | - | _ |
| 20-19-426-029-0000 | 7010 S HONORE ST | Owned by City - | RS-3 | 17 WEST ENGLEWOOD | Partially Verified | = | |
| 20-30-214-024-0000 | 7200 S MARSHFIELD AVE | Owned by City - | RS-2 | 17 WEST ENGLEWOOD | Unverified | - | |
| 20-20-307-009-0000 | 6745 S ELIZABETH ST | Owned by City - | RS-3 | 17 WEST ENGLEWOOD | Partially Verified | - | |
| 20-20-326-010-0000 | 7029 S LAFLIN ST 7402 S PEORIA ST | Owned by City - | RS-3 RS-3 | 17 WEST ENGLEWOOD 17 ENGLEWOOD | Partially Verified | - | |
| 20-29-228-019-0000 20-33-112-001-0000 | 525 W 80TH ST | Owned by City - Owned by City - | RS-3 | 17 CHATHAM | Partially Verified Unverified | | |
| 20-33-115-009-0000 | 8029 S VINCENNES AVE | Owned by City - | RS-3 | 17 CHATHAM | Unverified | - | _ |
| 20-28-414-025-0000 | 7744 S VINCENNES AVE | Owned by City - | C1-2 | 17 GREATER GRAND CROSSING | Unverified | - | |
| 20-19-415-029-0000 | 6816 S ASHLAND AVE | Owned by City - | B3-2 | 17 WEST ENGLEWOOD | Unverified | - | |
| 20-29-133-002-0000 | 1279 W 74TH PL | Owned by City - | RS-2 | 17 WEST ENGLEWOOD | Partially Verified | - | |
| 20-28-319-004-0000 | 7719 S NORMAL AVE | Owned by City - | RT-4 RS-3 | 17 GREATER GRAND CROSSING 17 CHATHAM | Unverified Unverified | - | |
| 20-33-112-029-0000 20-29-216-009-0000 | 8034 S NORMAL AVE 7325 S RACINE AVE | Owned by City - Owned by City - | R3-3 B1-1 | 17 ENGLEWOOD | Unverified | | |
| 20-19-312-006-0000 | 6815 S OAKLEY AVE | Owned by City - | RS-2 | 17 CHICAGO LAWN | Unverified | - | _ |
| 20-19-421-005-0000 | 1713 W 69TH ST | Owned by City - | RS-3 | 17 WEST ENGLEWOOD | Unverified | = | |
| 20-33-112-013-0000 | 8023 S PARNELL AVE | Owned by City - | RS-3 | 17 CHATHAM | Partially Verified | - | |
| 20-28-318-004-0000 | 7707 S FIELDING AVE | Owned by City - | RT-4 | 17 GREATER GRAND CROSSING | Partially Verified | - | - |
| 20-30-214-014-0000 20-19-422-004-0000 | 7237 S PAULINA ST 1651 W 69TH ST | Owned by City - Owned by City - | RS-2 RS-3 | 17 WEST ENGLEWOOD 17 WEST ENGLEWOOD | Unverified Unverified | - | |
| | 1031 W 0311131 | Owned by City - | | | | - | |
| | 6944 S BELL AVE | Owned by City - | RS-2 | 17 CHICAGO LAWN | Unverified | - | |
| 20-19-323-039-0000 20-19-426-019-0000 | 6944 S BELL AVE 7043 S WOLCOTT AVE | Owned by City - Owned by City - | RS-2 RS-3 | 17 CHICAGO LAWN 17 WEST ENGLEWOOD | Unverified Partially Verified | - | |
| 20-19-323-039-0000 | | | | | | - - | |
| 20-19-323-039-0000 20-19-426-019-0000 20-30-121-048-0000 20-19-422-039-0000 | 7043 S WOLCOTT AVE 7358 S SEELEY AVE 6938 S MARSHFIELD AVE | Owned by City - Owned by City - Owned by City - | RS-3 RS-2 RS-3 | 17 WEST ENGLEWOOD 17 WEST ENGLEWOOD 17 WEST ENGLEWOOD | Partially Verified Partially Verified Unverified | - | |
| 20-19-323-039-0000 20-19-426-019-0000 20-30-121-048-0000 20-19-422-039-0000 20-20-314-010-0000 | 7043 S WOLCOTT AVE 7358 S SEELEY AVE 6938 S MARSHFIELD AVE 6827 S THROOP ST | Owned by City - Owned by City - Owned by City - Owned by City - | RS-3 RS-2 RS-3 RS-3 | 17 WEST ENGLEWOOD 17 WEST ENGLEWOOD 17 WEST ENGLEWOOD 17 WEST ENGLEWOOD | Partially Verified Partially Verified Unverified Unverified | - | |
| 20-19-323-039-0000 20-19-426-019-0000 20-30-121-048-0000 20-19-422-039-0000 20-20-314-010-0000 20-33-112-002-0000 | 7043 S WOLCOTT AVE 7358 S SEELEY AVE 6938 S MARSHFIELD AVE 6827 S THROOP ST 523 W 80TH ST | Owned by City - | RS-3 RS-2 RS-3 RS-3 RS-3 | 17 WEST ENGLEWOOD 17 WEST ENGLEWOOD 17 WEST ENGLEWOOD 17 WEST ENGLEWOOD 17 CHATHAM | Partially Verified Partially Verified Unverified Unverified Unverified | | |
| 20-19-323-039-0000 20-19-426-019-0000 20-30-121-048-0000 20-19-422-039-0000 20-20-314-010-0000 20-33-112-002-0000 20-28-311-005-0000 | 7043 S WOLCOTT AVE 7358 S SELEY AVE 6938 S MARSHFIELD AVE 6827 S THROOP ST 523 W 80TH ST 7600 S NORMAL AVE | Owned by City - | RS-3 RS-2 RS-3 RS-3 RS-3 RT-4 | 17 WEST ENGLEWOOD 17 WEST ENGLEWOOD 17 WEST ENGLEWOOD 17 WEST ENGLEWOOD 17 CHATHAM 17 GREATER GRAND CROSSING | Partially Verified Partially Verified Unverified Unverified Unverified Partially Verified | | |
| 20-19-323-039-0000 20-19-426-019-0000 20-30-121-048-0000 20-19-422-039-0000 20-20-314-010-0000 20-33-112-002-0000 | 7043 S WOLCOTT AVE 7358 S SEELEY AVE 6938 S MARSHFIELD AVE 6827 S THROOP ST 523 W 80TH ST | Owned by City - | RS-3 RS-2 RS-3 RS-3 RS-3 | 17 WEST ENGLEWOOD 17 WEST ENGLEWOOD 17 WEST ENGLEWOOD 17 WEST ENGLEWOOD 17 CHATHAM | Partially Verified Partially Verified Unverified Unverified Unverified | | |
| 20-19-323-039-0000 20-19-426-019-0000 20-30-121-048-0000 20-19-422-039-0000 20-20-314-010-0000 20-33-112-002-0000 20-28-311-005-0000 20-29-319-036-0000 | 7043 S WOLCOTT AVE 7358 S SEELEY AVE 6938 S MARSHIELD AVE 6827 S THROOP ST 523 W 80TH ST 7600 S NORMAL AVE 7302 S MORGAN ST | Owned by City - | RS-3 RS-2 RS-3 RS-3 RS-3 RT-4 RS-3 | 17 WEST ENGLEWOOD 17 WEST ENGLEWOOD 17 WEST ENGLEWOOD 17 WEST ENGLEWOOD 17 CHATHAM 17 GREATER GRAND CROSSING 17 ENGLEWOOD | Partially Verified Partially Verified Unverified Unverified Unverified Partially Verified Unverified | | |
| 20-19-323-039-0000 20-19-426-019-0000 20-30-121-048-0000 20-19-422-039-0000 20-20-314-010-0000 20-33-112-002-0000 20-28-311-005-0000 20-29-219-036-0000 20-20-307-028-0000 20-30-20-046-0000 20-30-200-046-0000 | 7043 S WOLCOTT AVE 7358 S SEELEY AVE 6938 S MARSHIELD AVE 6827 S THROOP ST 523 W 80TH ST 7600 S NORMAL AVE 7302 S MORGAN ST 6756 S RACINE AVE 7114 S PAULINA ST 7158 S WINCHESTER AVE | Owned by City | RS-3 RS-2 RS-3 RS-3 RS-3 RT-4 RS-3 RS-3 RS-2 RS-2 | 17 WEST ENGLEWOOD 17 WEST ENGLEWOOD 17 WEST ENGLEWOOD 17 WEST ENGLEWOOD 17 CHATHAM 17 GREATER GRAND CROSSING 17 ENGLEWOOD 17 WEST ENGLEWOOD 17 WEST ENGLEWOOD 17 WEST ENGLEWOOD 17 WEST ENGLEWOOD | Partially Verified Partially Verified Unverified Unverified Unverified Partially Verified Unverified Unverified Unverified Unverified Unverified Unverified | | |
| 20-19-323-039-0000 20-19-426-019-0000 20-39-121-048-0000 20-19-422-039-0000 20-20-314-010-0000 20-28-311-005-0000 20-28-311-005-0000 20-29-219-036-0000 20-20-307-028-0000 20-30-200-046-0000 20-19-420-004-0000 | 7043 S WOLCOTT AVE 7358 S SEELEY AVE 6938 S MARSHIELD AVE 6827 S THROOP ST 523 W 80TH ST 7600 S NORMAL AVE 7302 S MORGAN ST 6756 S RACINE AVE 7114 S PAULINA ST 1758 S WINCHESTER AVE 1751 W 69TH ST | Owned by City | RS-3 RS-2 RS-3 RS-3 RS-3 RT-4 RS-3 RS-3 RS-2 RS-2 | 17 WEST ENGLEWOOD 17 WEST ENGLEWOOD 17 WEST ENGLEWOOD 17 CHATHAM 17 GREATER GRAND CROSSING 17 ENGLEWOOD 17 WEST ENGLEWOOD | Partially Verified Partially Verified Unverified Unverified Unverified Partially Verified Unverified Unverified Unverified Unverified Unverified Unverified Unverified | | |
| 20-19-323-039-0000 20-19-426-019-0000 20-30-121-048-0000 20-19-422-039-0000 20-20-31-4-010-0000 20-33-112-002-0000 20-28-311-005-0000 20-29-219-036-0000 20-20-307-028-0000 20-30-205-047-0000 20-30-205-047-0000 20-30-205-047-0000 20-313-030-0000 | 7043 S WOLCOTT AVE 7358 S SEELEY AVE 6938 S MARSHFIELD AVE 6827 S THROOP ST 523 W 80TH ST 7600 S NORMAL AVE 7302 S MORGAN ST 6756 S RACINE AVE 7114 S PAULINA ST 7158 S WINCHESTER AVE 1751 W 69TH ST 6830 S THROOP ST | Owned by City - | RS-3 RS-2 RS-3 RS-3 RS-3 RT-4 RS-3 RS-3 RS-2 RS-2 RS-3 RS-3 | 17 WEST ENGLEWOOD 17 WEST ENGLEWOOD 17 WEST ENGLEWOOD 17 CHATHAM 17 GREATER GRAND CROSSING 17 ENGLEWOOD 17 WEST ENGLEWOOD | Partially Verified Partially Verified Unverified Unverified Unverified Partially Verified Unverified Unverified Unverified Unverified Unverified Unverified Unverified Unverified Unverified | | |
| 20-19-323-039-0000 20-19-426-019-0000 20-30-121-048-0000 20-19-422-039-0000 20-20-314-010-0000 20-33-112-002-0000 20-28-311-005-0000 20-29-219-036-0000 20-20-307-028-0000 20-30-026-047-0000 20-30-205-047-0000 20-30-205-047-0000 20-30-205-047-0000 20-30-205-047-0000 20-30-205-047-0000 20-20-31-305-0000 | 7043 S WOLCOTT AVE 7358 S SEELEY AVE 6938 S MARSHIELD AVE 6827 S THROOP ST 523 W 80TH ST 7600 S NORMAL AVE 7302 S MORGAN ST 6756 S RACINE AVE 7114 S PAULINA ST 7158 S WINCHESTER AVE 1751 W 69TH ST 6830 S THROOP ST 7545 S HALSTED ST | Owned by City | RS-3 RS-2 RS-3 RS-3 RS-3 RS-3 RS-3 RS-2 RS-2 RS-2 RS-3 RS-3 B1-2 | 17 WEST ENGLEWOOD 17 WEST ENGLEWOOD 17 WEST ENGLEWOOD 17 WEST ENGLEWOOD 17 CHATHAM 17 GREATER GRAND CROSSING 17 ENGLEWOOD 17 WEST ENGLEWOOD | Partially Verified Partially Verified Unverified | | |
| 20-19-323-039-0000 20-19-426-019-0000 20-30-121-048-0000 20-19-422-039-0000 20-20-31-4-010-0000 20-33-112-002-0000 20-28-311-005-0000 20-29-219-036-0000 20-20-307-028-0000 20-30-205-047-0000 20-30-205-047-0000 20-30-205-047-0000 20-313-030-0000 | 7043 S WOLCOTT AVE 7358 S SEELEY AVE 6938 S MARSHFIELD AVE 6827 S THROOP ST 523 W 80TH ST 7600 S NORMAL AVE 7302 S MORGAN ST 6756 S RACINE AVE 7114 S PAULINA ST 7158 S WINCHESTER AVE 1751 W 69TH ST 6830 S THROOP ST | Owned by City - | RS-3 RS-2 RS-3 RS-3 RS-3 RT-4 RS-3 RS-3 RS-2 RS-2 RS-3 RS-3 | 17 WEST ENGLEWOOD 17 WEST ENGLEWOOD 17 WEST ENGLEWOOD 17 CHATHAM 17 GREATER GRAND CROSSING 17 ENGLEWOOD 17 WEST ENGLEWOOD | Partially Verified Partially Verified Unverified Unverified Unverified Partially Verified Unverified Unverified Unverified Unverified Unverified Unverified Unverified Unverified Unverified | | |
| 20-19-323-039-0000 20-19-426-019-0000 20-30-121-048-0000 20-19-422-039-0000 20-20-314-010-0000 20-33-112-002-0000 20-28-311-005-0000 20-29-219-036-0000 20-30-205-047-0000 20-30-205-047-0000 20-30-205-047-0000 20-30-305-0000 20-28-300-012-0000 20-19-420-0000 20-19-436-013-0000 20-19-336-013-0000 20-19-336-013-0000 20-28-414-007-0000 | 7043 S WOLCOTT AVE 7358 S SEELEY AVE 6938 S MARSHIFLED AVE 6827 S THROOP ST 523 W 80TH ST 7600 S NORMAL AVE 7302 S MORGAN ST 6756 S RACINE AVE 7114 S PAULINA ST 7158 S WINCHESTER AVE 1751 W 69TH ST 6830 S THROOP ST 7545 S HALSTED ST 7024 S MARSHIFLED AVE 2025 W 70TH ST 7735 S STEWART AVE | Owned by City | RS-3 RS-2 RS-3 RS-3 RS-3 RS-3 RS-3 RS-2 RS-2 RS-3 RS-3 RS-3 RS-3 RS-3 RS-3 RS-3 RS-3 | 17 WEST ENGLEWOOD 17 WEST ENGLEWOOD 17 WEST ENGLEWOOD 17 WEST ENGLEWOOD 17 CHATHAM 17 GREATER GRAND CROSSING 17 ENGLEWOOD 17 WEST ENGLEWOOD 17 GREATER GRAND CROSSING | Partially Verified Partially Verified Unverified | | |
| 20-19-323-039-0000 20-19-426-019-0000 20-30-121-048-0000 20-19-422-039-0000 20-20-314-010-0000 20-32-31-12-002-0000 20-28-311-005-0000 20-29-219-036-0000 20-30-205-047-0000 20-30-205-047-0000 20-30-205-040-0000 20-19-420-004-0000 20-29-313-030-0000 20-28-300-012-0000 20-19-336-013-0000 20-28-414-007-0000 20-28-414-007-0000 20-28-414-007-0000 20-28-414-007-0000 | 7043 S WOLCOTT AVE 7358 S SEELEY AVE 6938 S MARSHIELD AVE 6827 S THROOP ST 523 W 80TH ST 7600 S NORMAL AVE 7302 S MORGAN ST 6756 S RACINE AVE 7114 S PAULINA ST 7158 S WINCHESTER AVE 1751 W 69TH ST 6830 S THROOP ST 7545 S HALSTED ST 7024 S MARSHFIELD AVE 2025 W 70TH ST 7735 S STEWART AVE 1253 W MARQUETTE RD | Owned by City | RS-3 RS-2 RS-3 RS-3 RS-3 RT-4 RS-3 RS-2 RS-2 RS-2 RS-3 B1-2 RS-3 RS-3 RS-3 RS-3 RS-3 | 17 WEST ENGLEWOOD 17 WEST ENGLEWOOD 17 WEST ENGLEWOOD 17 WEST ENGLEWOOD 17 CHATHAM 17 GREATER GRAND CROSSING 17 ENGLEWOOD 17 WEST ENGLEWOOD 17 ENSLEWOOD 17 ENSLEWOOD 17 WEST ENGLEWOOD 17 GREATER GRAND CROSSING 17 WEST ENGLEWOOD | Partially Verified Partially Verified Unverified Unverified Unverified Unverified Unverified Unverified Unverified Unverified Unverified Unverified Unverified Unverified Unverified Unverified Unverified Unverified Unverified Unverified Unverified Unverified Unverified Unverified Unverified Unverified Unverified Unverified Unverified Unverified Unverified Unverified Unverified Unverified Unverified Unverified Unverified Unverified Unverified Unverified Unverified Unverified Unverified Unverified Unverified Unverified Unverified Unverified Unverified Unverified Unverified Unverified Unverified Unverified Unverified Unverified Unverified Unverified Unverified Unverified Unverified Unverified Unverified Unverified Unverified Unverified Unverified Unverified Unverified Unverified Unverified Unverified Unverified Unverified Unverified Unverified Unverified Unverified Unverified Unverified Unverified Unverified Unverified Unverified Unverified Unverified Unverified Unverified Unverified Unverified Unverified Unverified Unverified Unverified Unverified Unverified Unverified Unverified Unverified Unverified Unverified Unverified Unverified Unverified Unverified Unverified Unverified Unverified Unverified Unverified Unverified Unverified Unverified Unverified Unverified Unverified Unverified Unverified Unverified Unverified Unverified Unverified Unverified Unverified Unverified Unverified Unverified Unverified Unverified Unverified Unverified Unverified Unverified Unverified Unverified Unverified Unverified Unverified Unverified Unverified Unverified Unverified Unverified Unverified Unverified Unverified Unverified Unverified Unverified Unverified Unverified Unverified Unverified Unverified Unverified Unverified Unverified Unverified Unverified Unverified Unverified Unverified Unverified Unverified Unverified Unverified Unverified Unverified Unverified Un | | |
| 20-19-323-039-0000 20-19-426-019-0000 20-30-121-048-0000 20-19-422-039-0000 20-20-314-010-0000 20-33-112-002-0000 20-28-311-005-0000 20-29-219-036-0000 20-20-307-028-0000 20-30-205-047-0000 20-30-205-047-0000 20-19-420-004-0000 20-19-430-0000 20-19-430-012-0000 20-19-430-012-0000 20-19-430-012-0000 20-19-336-013-0000 20-28-414-007-0000 20-19-346-002-0000 20-19-346-002-0000 20-19-316-002-0000 20-19-316-002-0000 | 7043 S WOLCOTT AVE 7358 S SEELEY AVE 6338 S MARSHFIELD AVE 6827 S THROOP ST 523 W 80TH ST 7600 S NORMAL AVE 7302 S MORGAN ST 6756 S RACINE AVE 7114 S PAULINA ST 7158 S WINCHESTER AVE 1751 W 69TH ST 6830 S THROOP ST 7545 S HALSTED ST 7024 S MARSHFIELD AVE 2025 W 70TH ST 7735 S STEWART AVE 1253 W MARQUETTE RD 1842 W 69TH ST | Owned by City | RS-3 RS-2 RS-3 RS-3 RS-3 RS-3 RS-3 RS-2 RS-3 RS-3 RS-3 RS-2 RS-3 RS-2 RS-3 RS-2 RS-3 RS-3 | 17 WEST ENGLEWOOD 17 WEST ENGLEWOOD 17 WEST ENGLEWOOD 17 WEST ENGLEWOOD 17 CHATHAM 17 GREATER GRAND CROSSING 17 ENGLEWOOD 17 WEST ENGLEWOOD | Partially Verified Partially Verified Unverified | | |
| 20-19-323-039-0000 20-19-426-019-0000 20-30-121-048-0000 20-19-422-039-0000 20-20-314-010-0000 20-28-311-005-0000 20-28-311-005-0000 20-29-219-036-0000 20-39-205-047-0000 20-30-200-046-0000 20-19-420-004-0000 20-29-310-0000 20-19-430-029-0000 20-19-336-013-0000 20-28-300-012-0000 20-19-336-013-0000 20-28-300-0000 20-19-410-040-0000 20-28-300-0000 20-19-410-040-0000 20-19-410-040-0000 20-19-410-040-0000 20-19-410-040-0000 20-19-410-040-0000 | 7043 S WOLCOTT AVE 7358 S SEELEY AVE 6938 S MARSHIFLED AVE 6827 S THROOP ST 523 W 80TH ST 7600 S NORMAL AVE 7302 S MORGAN ST 6756 S RACINE AVE 7114 S PAULINA ST 7158 S WINCHESTER AVE 1751 W 69TH ST 6830 S THROOP ST 7545 S HALSTED ST 7024 S MARSHIFLED AVE 2025 W 70TH ST 7735 S STEWART AVE 1253 W MARQUETTE RD 1842 W 69TH ST 6920 S PAULINA ST | Owned by City | RS-3 RS-2 RS-3 RS-3 RS-3 RS-3 RS-2 RS-2 RS-3 RS-3 RS-3 RS-3 RS-2 RS-3 RS-3 RS-3 RS-3 RS-3 RS-3 | 17 WEST ENGLEWOOD 17 WEST ENGLEWOOD 17 WEST ENGLEWOOD 17 WEST ENGLEWOOD 17 CHATHAM 17 GREATER GRAND CROSSING 17 ENGLEWOOD 17 WEST ENGLEWOOD | Partially Verified Partially Verified Unverified | | |
| 20-19-323-039-0000 20-19-426-019-0000 20-30-121-048-0000 20-19-422-039-0000 20-20-314-010-0000 20-33-112-002-0000 20-28-311-005-0000 20-29-219-036-0000 20-20-307-028-0000 20-30-205-047-0000 20-30-205-047-0000 20-19-420-004-0000 20-19-430-0000 20-19-430-029-0000 20-19-430-029-0000 20-19-336-013-0000 20-28-414-007-0000 20-19-336-013-0000 20-20-306-002-0000 20-19-4310-042-0000 | 7043 S WOLCOTT AVE 7358 S SEELEY AVE 6338 S MARSHFIELD AVE 6827 S THROOP ST 523 W 80TH ST 7600 S NORMAL AVE 7302 S MORGAN ST 6756 S RACINE AVE 7114 S PAULINA ST 7158 S WINCHESTER AVE 1751 W 69TH ST 6830 S THROOP ST 7545 S HALSTED ST 7024 S MARSHFIELD AVE 2025 W 70TH ST 7735 S STEWART AVE 1253 W MARQUETTE RD 1842 W 69TH ST | Owned by City | RS-3 RS-2 RS-3 RS-3 RS-3 RS-3 RS-3 RS-2 RS-3 RS-3 RS-3 RS-2 RS-3 RS-2 RS-3 RS-2 RS-3 RS-3 | 17 WEST ENGLEWOOD 17 WEST ENGLEWOOD 17 WEST ENGLEWOOD 17 WEST ENGLEWOOD 17 CHATHAM 17 GREATER GRAND CROSSING 17 ENGLEWOOD 17 WEST ENGLEWOOD | Partially Verified Partially Verified Unverified | | |
| 20-19-323-039-0000 20-19-426-019-0000 20-30-121-048-0000 20-19-422-039-0000 20-20-314-010-0000 20-32-311-002-0000 20-28-311-002-0000 20-29-219-036-0000 20-30-200-046-0000 20-30-200-046-0000 20-19-420-004-0000 20-28-300-012-0000 20-19-430-029-0000 20-19-336-013-0000 20-28-310-0000 20-28-310-0000 20-19-4310-0000 20-28-310-0000 20-19-4310-0000 20-28-310-0000 20-31-0000 20-31-0000 20-31-0000 20-31-0000 20-31-0000 20-31-0000 20-31-0000 20-31-00000 20-31-100000 20-31-112-012-0000 | 7043 S WOLCOTT AVE 7358 S SEELEY AVE 6938 S MARSHFIELD AVE 6938 S MARSHFIELD AVE 6932 S T HROOP ST 7600 S NORMAL AVE 7302 S MORGAN ST 6756 S RACINE AVE 7114 S PAULINA ST 7158 S WINCHESTER AVE 1751 W 697H ST 6830 S THROOP ST 7545 S HALSTED ST 7024 S MARSHFIELD AVE 2025 W 70TH ST 7735 S STEWART AVE 1253 W MARQUETTE RD 1842 W 697H ST 6920 S PAULINA ST | Owned by City | RS-3 RS-2 RS-3 RS-3 RS-3 RS-3 RS-3 RS-2 RS-3 RS-3 RS-3 RS-3 RS-3 RS-3 RS-3 RS-3 | 17 WEST ENGLEWOOD 17 WEST ENGLEWOOD 17 WEST ENGLEWOOD 17 WEST ENGLEWOOD 17 CHATHAM 17 GREATER GRAND CROSSING 17 ENGLEWOOD 17 WEST ENGLEWOOD 17 CHATHAM | Partially Verified Partially Verified Unverified | | |
| 20-19-323-039-0000 20-19-426-019-0000 20-30-121-048-0000 20-19-422-039-0000 20-20-314-010-0000 20-32-311-002-0000 20-28-311-002-0000 20-32-31-005-0000 20-30-205-047-0000 20-30-205-047-0000 20-30-205-047-0000 20-31-3420-004-0000 20-19-431-0000 20-19-431-0000 20-19-431-0000 20-28-310-0000 20-19-431-0000 20-19-431-0000 20-19-431-0000 20-19-431-0000 20-19-431-0000 20-19-431-0000 20-33-3112-012-0000 20-39-415-022-0000 20-19-4410-0000 20-29-415-022-0000 20-19-4410-0000 20-29-415-022-0000 20-19-4410-0000 20-29-415-022-0000 20-19-4410-0000 | 7043 S WOLCOTT AVE 7358 S SEELEY AVE 6938 S MARSHFIELD AVE 6938 S MARSHFIELD AVE 6827 S THROOP ST 7600 S NORMAL AVE 7302 S MORGAN ST 6756 S RACINE AVE 7114 S PAULINA ST 7158 S WINCHESTER AVE 1751 W 697H ST 6830 S THROOP ST 7545 S HALSTED ST 7024 S MARSHFIELD AVE 2025 W 70TH ST 7735 S STEWART AVE 1253 W MARQUETTE RD 1842 W 697H ST 6920 S PAULINA ST 8047 S PARNELL AVE 1823 W 697H ST 7614 S HALSTED ST 1743 W 697H ST | Owned by City | RS-3 RS-2 RS-3 RS-3 RS-3 RS-3 RS-2 RS-2 RS-2 RS-3 RS-3 RS-3 RS-3 RS-3 RS-3 RS-3 RS-3 | 17 WEST ENGLEWOOD 17 WEST ENGLEWOOD 17 WEST ENGLEWOOD 17 WEST ENGLEWOOD 17 CHATHAM 17 GREATER GRAND CROSSING 17 ENGLEWOOD 17 WEST ENGLEWOOD 17 CHATHAM 17 WEST ENGLEWOOD 17 AUBURN GRESHAM 17 WEST ENGLEWOOD | Partially Verified Partially Verified Unverified | | |
| 20-19-323-039-0000 20-19-426-019-0000 20-30-121-048-0000 20-19-422-039-0000 20-20-314-010-0000 20-33-112-002-0000 20-28-311-005-0000 20-29-219-036-0000 20-20-307-028-0000 20-30-205-047-0000 20-30-205-047-0000 20-313-030-0000 20-28-300-012-0000 20-19-430-029-0000 20-19-430-0000 20-29-313-0000 20-29-313-0000 20-19-430-0000 20-19-431-0000 20-19-431-0000 20-19-431-0000 20-19-431-010000 20-19-411-010000 20-19-411-010000 20-19-411-010000 20-19-411-010000 20-19-411-010000 20-19-411-010000 20-19-411-010000 20-19-411-010000 20-19-411-002-0000 20-19-411-002-0000 20-19-410-000000 20-19-410-00000 20-19-410-000000 20-19-228-020-00000 20-29-228-020-0000 | 7043 S WOLCOTT AVE 7358 S SEELEY AVE 6938 S MARSHFIELD AVE 6938 S MARSHFIELD AVE 6938 S MARSHFIELD AVE 6938 S MORTH ST 7600 S NORMAL AVE 7302 S MORGAN ST 6756 S RACINE AVE 7114 S PAULINA ST 7158 S WINCHESTER AVE 1751 W 69TH ST 6830 S THROOP ST 7545 S HALSTED ST 7024 S MARSHFIELD AVE 2025 W 70TH ST 7735 S STEWART AVE 1253 W MARQUETTE RD 1842 W 69TH ST 6920 S PAULINA ST 6920 S PAULINA ST 6920 S PAULINA ST 6931 S PARELL AVE 1823 W 69TH ST 7614 S HALSTED ST 7614 S HALSTED ST 7614 S HALSTED ST 7143 W 69TH ST 7143 W 69TH ST | Owned by City | RS-3 RS-2 RS-3 RS-3 RS-3 RS-3 RS-3 RS-2 RS-2 RS-3 B1-2 RS-3 RS-3 RS-3 RS-3 RS-3 RS-3 RS-3 RS-3 | 17 WEST ENGLEWOOD 17 WEST ENGLEWOOD 17 WEST ENGLEWOOD 17 WEST ENGLEWOOD 17 CHATHAM 17 GREATER GRAND CROSSING 17 ENGLEWOOD 17 WEST ENGLEWOOD 17 CHATHAM 17 WEST ENGLEWOOD 17 AUBURN GRESHAM 17 WEST ENGLEWOOD 17 AUBURN GRESHAM 17 WEST ENGLEWOOD 17 ENGLEWOOD 17 ENGLEWOOD 18 WEST ENGLEWOOD 19 WEST ENGLEWOOD 17 AUBURN GRESHAM 17 WEST ENGLEWOOD 17 ENGLEWOOD 18 MEGLEWOOD 19 WEST ENGLEWOOD | Partially Verified Partially Verified Unverified | | |
| 20-19-323-039-0000 20-19-426-019-0000 20-30-121-048-0000 20-19-422-039-0000 20-20-314-010-0000 20-28-311-005-0000 20-28-311-005-0000 20-28-311-005-0000 20-29-219-036-0000 20-30-205-047-0000 20-30-200-046-0000 20-19-420-004-0000 20-19-430-029-0000 20-19-336-013-0000 20-28-300-012-0000 20-19-311-010-0000 20-28-300-012-0000 20-19-411-0000 20-306-002-0000 20-19-411-0000 20-33-112-012-0000 20-39-410-002-0000 20-19-419-0000 20-39-410-0000 20-39-410-0000 20-39-410-0000 20-39-415-022-0000 20-39-420-0000 20-39-420-0000 20-39-420-0000 20-39-431-012-0000 20-39-431-012-0000 20-39-431-012-0000 20-39-431-012-0000 20-39-431-012-0000 20-39-431-012-0000 20-39-431-012-0000 20-39-431-012-0000 20-39-431-012-0000 | 7043 S WOLCOTT AVE 7358 S SEELEY AVE 6938 S MARSHIFLED AVE 6827 S THROOP ST 523 W 80TH ST 7600 S NORMAL AVE 7302 S MORGAN ST 6756 S RACINE AVE 7114 S PAULINA ST 71158 S WINCHESTER AVE 1751 W 69TH ST 6830 S THROOP ST 7545 S HALSTED ST 7024 S MARSHIFLED AVE 2025 W 70TH ST 7735 S STEWART AVE 1253 W MARQUETTE RD 1842 W 69TH ST 6920 S PAULINA ST 8047 S PARNELL AVE 1823 W 69TH ST 7614 S HALSTED ST 1743 W 69TH ST 7614 S HALSTED ST 1743 W 69TH ST 7615 S PEORIA ST 7723 S FIELDING AVE | Owned by City | RS-3 RS-2 RS-3 RS-3 RS-3 RS-3 RS-3 RS-2 RS-2 RS-2 RS-3 B1-2 RS-3 RS-3 RS-3 RS-3 RS-3 RS-3 RS-3 RS-3 | 17 WEST ENGLEWOOD 17 WEST ENGLEWOOD 17 WEST ENGLEWOOD 17 WEST ENGLEWOOD 17 CHATHAM 17 GREATER GRAND CROSSING 17 ENGLEWOOD 17 WEST ENGLEWOOD 17 AUBURN GRESHAM 17 WEST ENGLEWOOD 17 ENGLEWOOD 17 GREATER GRAND CROSSING | Partially Verified Partially Verified Unverified Partially Verified Unverified | | |
| 20-19-323-039-0000 20-19-426-019-0000 20-30-121-048-0000 20-19-422-039-0000 20-20-314-010-0000 20-33-112-002-0000 20-28-311-005-0000 20-29-219-036-0000 20-30-205-047-0000 20-30-205-047-0000 20-30-200-046-0000 20-19-420-0004-0000 20-19-430-029-0000 20-19-430-029-0000 20-19-431-030-0000 20-28-311-012-0000 20-19-410-002-0000 20-19-410-002-0000 20-19-410-002-0000 20-19-410-002-0000 20-19-410-002-0000 20-19-410-002-0000 20-19-410-002-0000 20-19-410-002-0000 20-19-421-0000 20-19-421-0000 20-19-421-0000 20-29-411-002-0000 20-29-218-022-0000 20-29-218-022-0000 20-29-218-020-0000 20-29-218-020-0000 20-29-218-018-010000 20-29-218-018-0100000 20-29-218-018-010000 | 7043 S WOLCOTT AVE 7358 S SEELEY AVE 6338 S MARSHFIELD AVE 6827 S THROOP ST 7600 S NORMAL AVE 7302 S MORGAN ST 6756 S RACINE AVE 7114 S PAULINA ST 7158 S WINCHESTER AVE 1751 W 697H ST 6830 S THROOP ST 7545 S HALSTED ST 7024 S MARSHFIELD AVE 2025 W 70TH ST 7735 S STEWART AVE 1253 W MARQUETTE RD 1842 W 697H ST 6920 S PAULINA ST 6920 S PAULINA ST 1743 S S STEWART AVE 1253 W MARQUETTE RD 1842 W 697H ST 6920 S PAULISA ST 6920 S PAULISA ST 7406 S PEORIA ST 7406 S PEORIA ST 7438 W 697H ST 7406 S PEORIA ST 7438 S FIELDING AVE 73314 S PEORIA ST | Owned by City | RS-3 RS-2 RS-3 RS-3 RS-3 RS-3 RS-2 RS-2 RS-2 RS-3 RS-3 RS-3 RS-3 RS-3 RS-3 RS-3 RS-3 | 17 WEST ENGLEWOOD 17 WEST ENGLEWOOD 17 WEST ENGLEWOOD 17 WEST ENGLEWOOD 17 CHATHAM 17 GREATER GRAND CROSSING 17 ENGLEWOOD 17 WEST ENGLEWOOD 17 CHATHAM 17 WEST ENGLEWOOD 17 AUBURN GRESHAM 17 WEST ENGLEWOOD 17 ENGLEWOOD 17 ENGLEWOOD 17 ENGLEWOOD 17 GREATER GRAND CROSSING 17 ENGLEWOOD | Partially Verified Partially Verified Unverified | | |
| 20-19-323-039-0000 20-19-426-019-0000 20-30-121-048-0000 20-19-422-039-0000 20-20-314-010-0000 20-28-311-005-0000 20-28-311-005-0000 20-28-311-005-0000 20-29-219-036-0000 20-30-205-047-0000 20-30-200-046-0000 20-19-420-004-0000 20-19-430-029-0000 20-19-336-013-0000 20-28-300-012-0000 20-19-311-010-0000 20-28-300-012-0000 20-19-411-0000 20-306-002-0000 20-19-411-0000 20-33-112-012-0000 20-39-410-002-0000 20-19-419-0000 20-39-410-0000 20-39-410-0000 20-39-410-0000 20-39-415-022-0000 20-39-420-0000 20-39-420-0000 20-39-420-0000 20-39-431-012-0000 20-39-431-012-0000 20-39-431-012-0000 20-39-431-012-0000 20-39-431-012-0000 20-39-431-012-0000 20-39-431-012-0000 20-39-431-012-0000 20-39-431-012-0000 | 7043 S WOLCOTT AVE 7358 S SEELEY AVE 6938 S MARSHIFLED AVE 6827 S THROOP ST 523 W 80TH ST 7600 S NORMAL AVE 7302 S MORGAN ST 6756 S RACINE AVE 7114 S PAULINA ST 71158 S WINCHESTER AVE 1751 W 69TH ST 6830 S THROOP ST 7545 S HALSTED ST 7024 S MARSHIFLED AVE 2025 W 70TH ST 7735 S STEWART AVE 1253 W MARQUETTE RD 1842 W 69TH ST 6920 S PAULINA ST 8047 S PARNELL AVE 1823 W 69TH ST 7614 S HALSTED ST 1743 W 69TH ST 7614 S HALSTED ST 1743 W 69TH ST 7615 S PEORIA ST 7723 S FIELDING AVE | Owned by City | RS-3 RS-2 RS-3 RS-3 RS-3 RS-3 RS-3 RS-2 RS-2 RS-2 RS-3 B1-2 RS-3 RS-3 RS-3 RS-3 RS-3 RS-3 RS-3 RS-3 | 17 WEST ENGLEWOOD 17 WEST ENGLEWOOD 17 WEST ENGLEWOOD 17 WEST ENGLEWOOD 17 CHATHAM 17 GREATER GRAND CROSSING 17 ENGLEWOOD 17 WEST ENGLEWOOD 17 AUBURN GRESHAM 17 WEST ENGLEWOOD 17 ENGLEWOOD 17 GREATER GRAND CROSSING | Partially Verified Partially Verified Unverified Partially Verified Unverified | | |
| 20-19-323-039-0000 20-19-426-019-0000 20-30-121-048-0000 20-19-422-039-0000 20-20-314-010-0000 20-33-112-002-0000 20-28-311-005-0000 20-28-311-005-0000 20-30-205-047-0000 20-30-205-047-0000 20-30-205-047-0000 20-31-3030-0000 20-19-420-004-0000 20-19-430-029-0000 20-19-430-029-0000 20-19-430-029-0000 20-19-410-020-0000 20-19-410-020-0000 20-19-410-020-0000 20-19-410-020-0000 20-19-410-0000 20-29-3112-012-0000 20-29-318-011-0000 20-29-228-020-0000 20-29-3318-011-0000 20-29-3211-021-0000 20-29-311-021-0000 20-29-311-021-0000 20-29-3130-0000 20-29-3130-0000 20-29-3130-0000 20-29-3130-0000 20-29-3130-0000 20-29-3130-0000 20-29-3130-0000 20-29-3130-0000 20-29-311-023-0000 20-29-311-023-0000 20-29-311-023-0000 | 7043 S WOLCOTT AVE 7358 S SEELEY AVE 6338 S MARSHFIELD AVE 6827 S THROOP ST 523 W 80TH ST 7600 S NORMAL AVE 7302 S MORGAN ST 6756 S RACINE AVE 7314 S PAULINA ST 7158 S WINCHESTER AVE 1714 S PAULINA ST 7158 S WINCHESTER AVE 1751 W 69TH ST 6830 S THROOP ST 7545 S HALSTED ST 7024 S MARSHFIELD AVE 2025 W 70TH ST 7735 S STEWART AVE 1253 W MARQUETTE RD 1842 W 69TH ST 6920 S PAULINA ST 6920 S PAULINA ST 6920 S PAULINA ST 7614 S HALSTED ST 7746 S S FIELDING AVE 7314 S PEORIA ST 7723 S FIELDING AVE 7314 S PEORIA ST 1650 W 71ST ST 6944 S PAULINA ST 66412 S LOOMIS BLVD | Owned by City | RS-3 RS-2 RS-3 RS-3 RS-3 RS-3 RS-3 RS-2 RS-2 RS-3 RS-3 RS-3 RS-3 RS-3 RS-3 RS-3 RS-3 | 17 WEST ENGLEWOOD 17 WEST ENGLEWOOD 17 WEST ENGLEWOOD 17 WEST ENGLEWOOD 17 CHATHAM 17 GREATER GRAND CROSSING 17 ENGLEWOOD 17 WEST ENGLEWOOD 17 CHATHAM 17 WEST ENGLEWOOD 17 CHATHAM 17 WEST ENGLEWOOD 17 GREATER GRAND CROSSING 17 ENGLEWOOD 17 GREATER GRAND CROSSING 17 ENGLEWOOD 17 ENGLEWOOD 17 ENGLEWOOD 17 ENGLEWOOD 17 WEST ENGLEWOOD | Partially Verified Partially Verified Unverified | | |
| 20-19-323-039-0000 20-19-426-019-0000 20-30-121-048-0000 20-19-422-039-0000 20-20-314-010-0000 20-33-112-002-0000 20-28-311-005-0000 20-29-219-036-0000 20-30-205-047-0000 20-30-205-047-0000 20-30-205-047-0000 20-313-030-0000 20-19-431-0000 20-19-431-0000 20-19-431-0000 20-19-431-0000 20-19-431-0000 20-19-431-0000 20-19-431-0000 20-19-431-0000 20-19-431-0000 20-19-411-0000 20-19-411-0000 20-19-411-0000 20-19-411-0000 20-19-411-0000 20-19-411-0000 20-19-411-0000 20-19-411-0000 20-19-411-0000 20-19-411-00000 20-19-411-0000 20-19-411-0000 20-19-411-0000 20-19-411-0000 20-19-411-0000 20-19-411-0000 20-19-411-0000 20-19-411-0000 20-19-411-0000 20-19-411-0000 20-19-411-0000 20-19-411-0000 20-19-411-0000 20-19-411-0000 20-19-411-0000 20-19-411-0000 20-19-411-00000 20-19-411-0000 | 7043 S WOLCOTT AVE 7358 S SEELEY AVE 6938 S MARSHFIELD AVE 6938 S MARSHFIELD AVE 6938 S MARSHFIELD AVE 6938 S MORTH ST 7600 S NORMAL AVE 7302 S MORGAN ST 6756 S RACINE AVE 7114 S PAULINA ST 7158 S WINCHESTER AVE 1751 W 69TH ST 6830 S THROOP ST 7545 S HALSTED ST 7024 S MARSHFIELD AVE 2025 W 70TH ST 7735 S STEWART AVE 1253 W MARQUETTE RD 1842 W 69TH ST 6920 S PAULINA ST 6940 S PAULINA ST 7614 S HALSTED ST 7743 K 69TH ST 77614 S HALSTED ST 77614 S HALSTED ST 77614 S HALSTED ST 77615 S FERDING ST 77615 S FERDING ST 77616 S PEORIA ST 77616 V 69TH ST 77616 S PEORIA ST 77616 S PEORIA ST 1650 W 71ST ST 6944 S PAULINA ST 6942 S PAULINA ST 6612 S LOOMIS BLVD 7028 S MARSHFIELD AVE | Owned by City | RS-3 RS-2 RS-3 RS-3 RS-3 RS-3 RS-2 RS-2 RS-2 RS-3 B1-2 RS-3 RS-3 RS-3 RS-3 RS-3 RS-3 RS-3 RS-3 | 17 WEST ENGLEWOOD 17 WEST ENGLEWOOD 17 WEST ENGLEWOOD 17 WEST ENGLEWOOD 17 CHATHAM 17 GREATER GRAND CROSSING 17 ENGLEWOOD 17 WEST ENGLEWOOD 17 CHATHAM 17 WEST ENGLEWOOD 17 GREATER GRAND CROSSING 17 WEST ENGLEWOOD 17 GREATER GRAND CROSSING 17 WEST ENGLEWOOD 17 GREATER GRAND CROSSING 17 ENGLEWOOD 17 WEST ENGLEWOOD | Partially Verified Partially Verified Unverified | | |
| 20-19-323-039-0000 20-19-426-019-0000 20-30-121-048-0000 20-19-422-039-0000 20-20-314-010-0000 20-28-311-005-0000 20-28-311-005-0000 20-28-311-005-0000 20-29-219-036-0000 20-30-200-046-0000 20-30-200-046-0000 20-19-420-004-0000 20-19-430-031-0000 20-19-430-039-0000 20-19-430-039-0000 20-19-430-039-0000 20-19-430-039-0000 20-19-431-030-0000 20-33-112-012-0000 20-33-112-012-0000 20-39-410-0000 20-39-410-0000 20-39-410-0000 20-39-410-0000 20-39-410-0000 20-39-411-012-0000 20-39-411-012-0000 20-39-411-012-0000 20-39-411-012-0000 20-39-411-012-0000 20-39-411-012-0000 20-29-411-012-0000 20-29-411-012-0000 20-29-411-012-0000 20-29-411-012-0000 20-29-411-012-0000 20-29-411-012-0000 20-29-411-012-0000 20-29-411-012-0000 20-29-411-012-0000 20-29-411-012-0000 20-29-411-012-0000 20-29-411-012-0000 20-29-411-012-0000 20-29-430-031-0000 20-29-430-031-0000 20-29-430-031-0000 | 7043 S WOLCOTT AVE 7358 S SEELEY AVE 6938 S MARSHEIELD AVE 6827 S THROOP ST 523 W 80TH ST 7600 S NORMAL AVE 7302 S MORGAN ST 6756 S RACINE AVE 7114 S PAULINA ST 7158 S WINCHESTER AVE 1751 W 69TH ST 6830 S THROOP ST 7545 S HALSTED ST 7024 S MARSHFIELD AVE 2025 W 70TH ST 7735 S STEWART AVE 1253 W MARQUETTE RD 1842 W 69TH ST 6920 S PAULINA ST 8047 S PARNELL AVE 1233 W 69TH ST 7614 S HALSTED ST 7723 S FIELDING AVE 7314 S PEORIA ST 7723 S FIELDING AVE 7314 S PEORIA ST 1650 W 715T ST 6944 S PAULINA ST 6944 S PAULINA ST 6954 S PAULINA ST 6964 S PAULINA ST 6975 S FIELDING AVE 7314 S PEORIA ST 6976 S PAULINA ST 6976 S PAULINA ST 6977 S S STEWART AVE 7777 S S STEWART S S 6977 S S STEWART S S 6978 | Owned by City | RS-3 RS-3 RS-3 RS-3 RS-3 RS-3 RS-3 RS-2 RS-2 RS-2 RS-3 B1-2 RS-3 RS-3 RS-3 RS-3 RS-3 RS-3 RS-3 RS-3 | 17 WEST ENGLEWOOD 17 WEST ENGLEWOOD 17 WEST ENGLEWOOD 17 WEST ENGLEWOOD 17 CHATHAM 17 GREATER GRAND CROSSING 17 ENGLEWOOD 17 WEST ENGLEWOOD 17 GREATER GRAND CROSSING 17 WEST ENGLEWOOD 17 GREATER GRAND CROSSING 17 ENGLEWOOD 17 GREATER GRAND CROSSING 17 ENGLEWOOD 17 WEST ENGLEWOOD 17 GREATER GRAND CROSSING | Partially Verified Partially Verified Unverified Partially Verified Partially Verified Unverified | | |
| 20-19-323-039-0000 20-19-426-019-0000 20-30-121-048-0000 20-19-422-039-0000 20-20-314-010-0000 20-33-112-002-0000 20-28-311-005-0000 20-28-311-005-0000 20-30-205-047-0000 20-30-205-047-0000 20-30-205-047-0000 20-31-3030-0000 20-19-420-004-0000 20-19-430-029-0000 20-19-430-029-0000 20-19-430-029-0000 20-19-410-020-0000 20-19-410-020-0000 20-19-410-020-0000 20-19-410-020-0000 20-29-3112-012-0000 20-29-3118-011-0000 20-29-228-020-0000 20-29-3118-011-0000 20-29-228-020-0000 20-19-430-038-0000 20-19-431-038-0000 20-19-431-038-0000 20-19-431-038-0000 20-19-431-038-0000 20-19-431-038-0000 20-19-431-038-0000 20-19-431-038-0000 20-19-431-038-0000 20-19-431-038-0000 20-19-431-038-0000 20-19-431-038-0000 20-19-431-038-0000 20-19-431-038-0000 20-19-431-038-0000 20-19-431-038-0000 20-19-431-038-0000 20-19-431-038-0000 20-19-431-038-0000 20-19-431-038-0000 20-19-431-038-0000 20-19-431-038-0000 20-19-431-038-0000 20-28-320-010-0000 20-28-320-010-0000 | 7043 S WOLCOTT AVE 7358 S SEELEY AVE 6338 S MARSHFIELD AVE 6827 S THROOP ST 7600 S NORMAL AVE 7302 S MORGAN ST 6756 S RACINE AVE 7314 S PAULINA ST 7158 S WINCHESTER AVE 7151 W 69TH ST 6830 S THROOP ST 7545 S HALSTED ST 7024 S MARSHFIELD AVE 2025 W 70TH ST 7735 S STEWART AVE 1253 W MARQUETTE RD 1842 W 69TH ST 6920 S PAULINA ST 6920 S PAULINA ST 7735 S STEWART AVE 1823 W 69TH ST 7614 S HALSTED ST 7614 S HALSTED ST 7614 S HALSTED ST 7614 S PORIA ST 7615 S PEORIA ST 7723 S FIELDING AVE 1823 W 69TH ST 7616 S PEORIA ST 1650 W 71ST ST 6644 S PAULINA ST 6812 S LOOMIS BLVD 7028 S MARSHFIELD AVE 7038 S MARSHFIELD AVE 7038 S MARSHFIELD AVE 7038 S MARSHFIELD AVE 7038 S STEWART AVE | Owned by City | RS-3 RS-2 RS-3 RS-3 RS-3 RS-3 RS-2 RS-2 RS-2 RS-3 RS-3 RS-3 RS-3 RS-3 RS-3 RS-3 RS-3 | 17 WEST ENGLEWOOD 17 WEST ENGLEWOOD 17 WEST ENGLEWOOD 17 WEST ENGLEWOOD 17 CHATHAM 17 GREATER GRAND CROSSING 17 ENGLEWOOD 17 WEST ENGLEWOOD 17 CHATHAM 17 WEST ENGLEWOOD 17 CHATHAM 17 WEST ENGLEWOOD 17 GREATER GRAND CROSSING 17 ENGLEWOOD 17 ENGLEWOOD 17 ENGLEWOOD 17 WEST ENGLEWOOD 17 GREATER GRAND CROSSING 17 WEST ENGLEWOOD 17 WEST ENGLEWOOD 17 WEST ENGLEWOOD | Partially Verified Partially Verified Unverified | | |
| 20-19-323-039-0000 20-19-426-019-0000 20-30-121-048-0000 20-19-422-039-0000 20-20-314-010-0000 20-331-112-002-0000 20-28-311-005-0000 20-28-311-005-0000 20-30-205-047-0000 20-30-205-047-0000 20-30-200-046-0000 20-19-420-004-0000 20-19-430-031-0000 20-19-430-039-0000 20-19-430-039-0000 20-19-430-039-0000 20-19-430-039-0000 20-19-431-032-0000 20-33-112-012-0000 20-33-112-012-0000 20-19-421-0000 20-19-430-038-0000 20-29-431-032-0000 20-29-431-032-0000 20-29-431-032-0000 20-29-431-032-0000 20-29-431-032-0000 20-29-431-032-0000 20-29-431-032-0000 20-29-431-032-0000 20-29-431-032-0000 20-29-431-033-0000 20-19-431-033-0000 20-19-431-033-0000 20-19-431-033-0000 20-19-431-033-0000 20-29-431-033-0000 20-29-430-033-0000 20-29-430-033-0000 20-29-430-031-0000 | 7043 S WOLCOTT AVE 7358 S SEELEY AVE 6938 S MARSHEIELD AVE 6827 S THROOP ST 523 W 80TH ST 7600 S NORMAL AVE 7302 S MORGAN ST 6756 S RACINE AVE 7114 S PAULINA ST 7158 S WINCHESTER AVE 1751 W 69TH ST 6830 S THROOP ST 7545 S HALSTED ST 7024 S MARSHFIELD AVE 2025 W 70TH ST 7735 S STEWART AVE 1253 W MARQUETTE RD 1842 W 69TH ST 6920 S PAULINA ST 8047 S PARNELL AVE 1233 W 69TH ST 7614 S HALSTED ST 7723 S FIELDING AVE 7314 S PEORIA ST 7723 S FIELDING AVE 7314 S PEORIA ST 1650 W 715T ST 6944 S PAULINA ST 6944 S PAULINA ST 6954 S PAULINA ST 6964 S PAULINA ST 6975 S FIELDING AVE 7314 S PEORIA ST 6976 S PAULINA ST 6976 S PAULINA ST 6977 S S STEWART AVE 7777 S S STEWART S S 6977 S S STEWART S S 6978 | Owned by City | RS-3 RS-3 RS-3 RS-3 RS-3 RS-3 RS-3 RS-2 RS-2 RS-2 RS-3 B1-2 RS-3 RS-3 RS-3 RS-3 RS-3 RS-3 RS-3 RS-3 | 17 WEST ENGLEWOOD 17 WEST ENGLEWOOD 17 WEST ENGLEWOOD 17 WEST ENGLEWOOD 17 CHATHAM 17 GREATER GRAND CROSSING 17 ENGLEWOOD 17 WEST ENGLEWOOD 17 GREATER GRAND CROSSING 17 WEST ENGLEWOOD 17 GREATER GRAND CROSSING 17 ENGLEWOOD 17 GREATER GRAND CROSSING 17 ENGLEWOOD 17 WEST ENGLEWOOD 17 GREATER GRAND CROSSING | Partially Verified Partially Verified Unverified Partially Verified Partially Verified Unverified | | |
| 20-19-323-039-0000 20-19-426-019-0000 20-30-121-048-0000 20-19-422-039-0000 20-20-314-010-0000 20-28-311-002-0000 20-28-311-002-0000 20-28-311-005-0000 20-30-205-047-0000 20-30-205-047-0000 20-30-205-047-0000 20-31-3030-0000 20-19-420-004-0000 20-19-430-029-0000 20-19-430-029-0000 20-19-430-029-0000 20-19-431-025-0000 20-19-410-020-0000 20-19-410-020-0000 20-19-410-020-0000 20-19-410-020-0000 20-29-3118-011-0000 20-29-228-020-0000 20-29-3118-011-0000 20-29-311-023-0000 20-19-430-038-0000 20-19-430-038-0000 20-19-431-038-0000 20-19-431-031-0000 20-29-311-023-0000 20-19-430-038-0000 20-19-430-038-0000 20-19-430-038-0000 20-19-430-038-0000 20-19-430-038-0000 20-19-430-038-0000 20-19-430-038-0000 20-19-430-038-0000 20-19-430-038-0000 20-19-430-038-0000 20-19-430-038-0000 20-19-430-038-0000 20-19-430-038-0000 20-19-430-038-0000 20-19-430-038-0000 20-19-430-038-0000 20-19-430-038-0000 20-19-430-038-0000 20-19-430-038-0000 20-19-430-038-0000 20-19-430-038-0000 20-19-430-038-0000 20-19-430-038-0000 20-19-336-041-0000 20-19-326-003-0000 | 7043 S WOLCOTT AVE 7358 S SEELEY AVE 6338 S MARSHFIELD AVE 6827 S THROOP ST 7600 S NORMAL AVE 7302 S MORGAN ST 6756 S RACINE AVE 7314 S PAULINA ST 7158 S WINCHESTER AVE 7151 W 69TH ST 6830 S THROOP ST 7545 S HALSTED ST 7024 S MARSHFIELD AVE 2025 W 70TH ST 7735 S STEWART AVE 1253 W MARQUETTE RD 1842 W 69TH ST 6920 S PAULINA ST 6920 S PAULINA ST 7735 S STEWART AVE 1823 W 69TH ST 7614 S HALSTED ST 7614 S HALSTED ST 7614 S HALSTED ST 7614 S PORIAL ST 7614 S PORIAL ST 7614 S PAULINA ST 6920 S PAULINA ST 6920 S PAULINA ST 6920 S PAULINA ST 6931 S PEORIA ST 7614 S HALSTED ST 7723 S FIELDING AVE 7723 S FIELDING AVE 7723 S STEWART AVE 7035 S HERMITAGE AVE 7002 S MARSHFIELD AVE 7708 S STEWART AVE | Owned by City | RS-3 RS-3 RS-3 RS-3 RS-3 RS-3 RS-3 RS-2 RS-2 RS-2 RS-3 RS-3 RS-3 RS-3 RS-3 RS-3 RS-3 RS-3 | 17 WEST ENGLEWOOD 17 WEST ENGLEWOOD 17 WEST ENGLEWOOD 17 WEST ENGLEWOOD 17 CHATHAM 17 GREATER GRAND CROSSING 17 ENGLEWOOD 17 WEST ENGLEWOOD 17 CHATHAM 17 WEST ENGLEWOOD 17 GREATER GRAND CROSSING 17 ENGLEWOOD 17 WEST ENGLEWOOD | Partially Verified Partially Verified Unverified | | |
| 20-19-323-039-0000 20-19-426-019-0000 20-19-426-019-0000 20-33-112-002-0000 20-20-314-010-0000 20-23-3112-002-0000 20-28-311-005-0000 20-28-311-005-0000 20-39-2019-036-0000 20-39-200-046-0000 20-39-200-046-0000 20-19-420-004-0000 20-19-420-004-0000 20-19-430-029-0000 20-19-430-029-0000 20-19-430-029-0000 20-19-410-042-0000 20-19-410-042-0000 20-19-410-0000 20-19-410-0000 20-19-410-0000 20-19-410-0000 20-19-410-0000 20-19-410-0000 20-19-410-0000 20-19-410-0000 20-19-410-0000 20-19-410-0000 20-19-410-0000 20-19-410-0000 20-29-221-0000 20-19-421-00000 20-19-421-00000 20-19-421-00000 20-19-421-00000 20-19-421-00000 20-19-421-00000 20-19-421-00000 20-19-421-000000 20-19-421-000000 20-19-421-00000000 20-19-421-000000 20-19-421-000000 20-19-421-000000 20-19-421-000000 20-19-421-000000 20-19-421-000000 20-19-336-001-00000 20-19-336-001-00000 20-19-336-001-00000 20-19-336-001-00000 20-19-336-001-00000 | 7043 S WOLCOTT AVE 7358 S SEELEY AVE 6938 S MARSHFIELD AVE 6938 S MARSHFIELD AVE 6827 S THROOP ST 523 W 80TH ST 7600 S NORMAL AVE 7302 S MORGAN ST 6756 S RACINE AVE 7114 S PAULINA ST 7158 S WINCHESTER AVE 1751 W 69TH ST 7658 S HALSTED ST 7024 S MARSHFIELD AVE 2025 W 70TH ST 7735 S STEWART AVE 1253 W MARQUETTE RD 1842 W 69TH ST 6920 S PAULINA ST 8047 S PARNELL AVE 1823 W 69TH ST 7614 S HALSTED ST 7735 S FIELDING AVE 7735 S FIELDING AVE 1863 S STEWART AVE 1873 S FIELDING AVE 1863 S FIELDING ST 7735 S FIELDING AVE 7740 S PEORIA ST 7735 S FIELDING AVE 7708 S FIENDING ST 7735 S FIELDING ST 7735 S FIENDING ST 7736 S FIEWART AVE 7736 S S TEWART AVE 7736 S S FIEWART AVE 7736 S S FIEWART AVE 7736 S S FIEWART AVE 7736 S FIENDING ST 2012 W 70TH PL 2118 W 69TH PL 1715 W 69TH ST | Owned by City | RS-3 RS-2 RS-3 RS-3 RS-3 RS-3 RS-2 RS-2 RS-2 RS-3 B1-2 RS-3 RS-3 RS-3 RS-3 RS-3 RS-3 RS-3 RS-3 | 17 WEST ENGLEWOOD 17 WEST ENGLEWOOD 17 WEST ENGLEWOOD 17 WEST ENGLEWOOD 17 CHATHAM 17 GREATER GRAND CROSSING 17 ENGLEWOOD 17 WEST ENGLEWOOD 17 CHATHAM 17 WEST ENGLEWOOD 17 GREATER GRAND CROSSING 17 ENGLEWOOD 17 ENGLEWOOD 17 ENGLEWOOD 17 WEST ENGLEWOOD | Partially Verified Partially Verified Unverified | | |
| 20-19-323-039-0000 20-19-426-019-0000 20-19-426-019-0000 20-30-121-048-0000 20-19-422-039-0000 20-20-314-010-0000 20-331-112-002-0000 20-28-311-005-0000 20-29-219-036-0000 20-30-205-047-0000 20-30-205-047-0000 20-30-205-047-0000 20-313-030-0000 20-19-430-0012-0000 20-19-430-029-0000 20-19-430-029-0000 20-19-431-030-0000 20-38-414-007-0000 20-19-421-0000 20-19-421-0000 20-19-421-0000 20-29-415-022-0000 20-19-421-0000 20-29-218-0000 20-29-218-0000 20-29-218-0000 20-29-415-0000 20-29-415-0000 20-29-415-00000 20-29-415-0000 20-29-415-0000 20-29-415-0000 20-29-415-0000 20-29-415-0000 20-29-311-03-0000 20-29-311-03-0000 20-29-311-03-0000 20-29-311-03-0000 20-29-311-03-0000 20-29-311-03-0000 20-29-311-03-0000 20-19-430-031-0000 20-29-336-041-0000 20-29-336-041-0000 20-19-426-026-0000 20-19-326-003-0000 20-19-326-003-0000 20-19-421-004-0000 20-19-321-0000 | 7043 S WOLCOTT AVE 7358 S SEELEY AVE 6338 S MARSHFIELD AVE 6827 S THROOP ST 7600 S NORMAL AVE 7302 S MORGAN ST 6756 S RACINE AVE 7114 S PAULINA ST 7158 S WINCHESTER AVE 1751 W 69TH ST 6830 S THROOP ST 7754 S HALSTED ST 7024 S MARSHFIELD AVE 2025 W 70TH ST 7735 S STEWART AVE 1253 W MARQUETTE RD 1842 W 69TH ST 6920 S PAULINA ST 8047 S PARNELL AVE 1823 W 69TH ST 7406 S PEORIA ST 1743 W 69TH ST 1743 S PEORIA ST 1650 W 715T ST 6812 S LOOMIS BLVD 7028 S MARSHFIELD NC 7723 S FIELDING AVE 7314 S PEORIA ST 1650 W 715T ST 6812 S LOOMIS BLVD 7028 S MARSHFIELD AVE 7039 S HERMITAGE AVE 7039 S HERMITAGE AVE 7039 S HERMITAGE AVE 7039 S HERMITAGE AVE 7032 S HONORE ST 2012 W 70TH PL 2118 W 69TH ST 1214 W 69TH ST 1214 W 69TH ST | Owned by City | RS-3 RS-3 RS-3 RS-3 RS-3 RS-3 RS-3 RS-2 RS-2 RS-2 RS-2 RS-3 RS-3 RS-3 RS-3 RS-3 RS-3 RS-3 RS-3 | 17 WEST ENGLEWOOD 17 WEST ENGLEWOOD 17 WEST ENGLEWOOD 17 WEST ENGLEWOOD 17 CHATHAM 17 GREATER GRAND CROSSING 17 ENGLEWOOD 17 WEST ENGLEWOOD 17 CHATHAM 17 WEST ENGLEWOOD 17 GREATER GRAND CROSSING 17 ENGLEWOOD 17 GREATER GRAND CROSSING 17 WEST ENGLEWOOD | Partially Verified Partially Verified Unverified | | |
| 20-19-323-039-0000 20-19-426-019-0000 20-30-121-048-0000 20-19-422-039-0000 20-20-314-010-0000 20-28-311-002-0000 20-28-311-002-0000 20-28-311-005-0000 20-29-219-036-0000 20-30-200-046-0000 20-30-200-046-0000 20-19-420-004-0000 20-19-430-029-0000 20-19-430-029-0000 20-19-430-029-0000 20-19-431-022-0000 20-19-431-022-0000 20-19-431-022-0000 20-19-431-022-0000 20-19-431-031-0000 20-29-318-011-0000 20-29-318-011-0000 20-29-311-023-0000 20-19-430-038-0000 20-19-430-038-0000 20-19-430-038-0000 20-19-430-038-0000 20-19-430-038-0000 20-19-430-038-0000 20-19-430-038-0000 20-19-430-038-0000 20-19-430-038-0000 20-19-430-038-0000 20-19-430-038-0000 20-19-430-038-0000 20-19-430-038-0000 20-19-430-038-0000 20-19-430-038-0000 20-19-430-038-0000 20-19-430-038-0000 20-19-431-0000 20-19-431-0000 20-19-431-0000 20-19-432-040-0000 20-19-432-040-0000 20-19-432-040-0000 20-19-432-040-0000 20-19-326-003-0000 20-19-432-105-0000 20-30-214-036-0000 | 7043 S WOLCOTT AVE 7358 S SEELEY AVE 6338 S MARSHFIELD AVE 6827 S THROOP ST 523 W 80TH ST 7600 S NORMAL AVE 7302 S MORGAN ST 6756 S RACINE AVE 7114 S PAULINA ST 7158 S WINCHESTER AVE 7151 W 69TH ST 6830 S THROOP ST 7545 S HALSTED ST 7024 S MARSHFIELD AVE 2025 W 70TH ST 7735 S STEWART AVE 1253 W MARQUETTE RD 1842 W 69TH ST 6920 S PAULINA ST 6920 S PAULINA ST 7614 S HALSTED ST 7614 S PEORIA ST 1650 W 71ST ST 6944 S PAULINA ST 6612 S LOOMIS BLVD 7028 S MARSHFIELD AVE 7708 S STEWART AVE 7002 S HONORE ST 2012 W 70TH PL 2118 W 69TH PL 1715 W 69TH PL 1715 W 69TH ST 1241 W 74TH ST 7230 S MARSHFIELD AVE | Owned by City | RS-3 RS-3 RS-3 RS-3 RS-3 RS-3 RS-3 RS-2 RS-2 RS-2 RS-3 RS-3 RS-3 RS-3 RS-3 RS-3 RS-3 RS-3 | 17 WEST ENGLEWOOD 17 WEST ENGLEWOOD 17 WEST ENGLEWOOD 17 WEST ENGLEWOOD 17 CHATHAM 17 GREATER GRAND CROSSING 17 ENGLEWOOD 17 WEST ENGLEWOOD 17 CHATHAM 17 WEST ENGLEWOOD 17 GREATER GRAND CROSSING 17 ENGLEWOOD 17 WEST ENGLEWOOD | Partially Verified Partially Verified Unverified | | |
| 20-19-323-039-0000 20-19-426-019-0000 20-19-426-019-0000 20-30-121-048-0000 20-19-422-039-0000 20-20-314-010-0000 20-331-112-002-0000 20-28-311-005-0000 20-29-219-036-0000 20-30-205-047-0000 20-30-205-047-0000 20-30-205-047-0000 20-313-030-0000 20-19-430-0012-0000 20-19-430-029-0000 20-19-430-029-0000 20-19-431-030-0000 20-38-414-007-0000 20-19-421-0000 20-19-421-0000 20-19-421-0000 20-29-415-022-0000 20-19-421-0000 20-29-218-0000 20-29-218-0000 20-29-218-0000 20-29-415-0000 20-29-415-0000 20-29-415-00000 20-29-415-0000 20-29-415-0000 20-29-415-0000 20-29-415-0000 20-29-415-0000 20-29-311-03-0000 20-29-311-03-0000 20-29-311-03-0000 20-29-311-03-0000 20-29-311-03-0000 20-29-311-03-0000 20-29-311-03-0000 20-19-430-031-0000 20-29-336-041-0000 20-29-336-041-0000 20-19-426-026-0000 20-19-326-003-0000 20-19-326-003-0000 20-19-421-004-0000 20-19-321-0000 | 7043 S WOLCOTT AVE 7358 S SEELEY AVE 6338 S MARSHFIELD AVE 6827 S THROOP ST 7600 S NORMAL AVE 7302 S MORGAN ST 6756 S RACINE AVE 7114 S PAULINA ST 7158 S WINCHESTER AVE 1751 W 69TH ST 6830 S THROOP ST 7754 S HALSTED ST 7024 S MARSHFIELD AVE 2025 W 70TH ST 7735 S STEWART AVE 1253 W MARQUETTE RD 1842 W 69TH ST 6920 S PAULINA ST 8047 S PARNELL AVE 1823 W 69TH ST 7406 S PEORIA ST 1743 W 69TH ST 1743 S PEORIA ST 1650 W 715T ST 6812 S LOOMIS BLVD 7028 S MARSHFIELD NC 7723 S FIELDING AVE 7314 S PEORIA ST 1650 W 715T ST 6812 S LOOMIS BLVD 7028 S MARSHFIELD AVE 7039 S HERMITAGE AVE 7039 S HERMITAGE AVE 7039 S HERMITAGE AVE 7039 S HERMITAGE AVE 7032 S HONORE ST 2012 W 70TH PL 2118 W 69TH ST 1214 W 69TH ST 1214 W 69TH ST | Owned by City | RS-3 RS-3 RS-3 RS-3 RS-3 RS-3 RS-3 RS-2 RS-2 RS-2 RS-2 RS-3 RS-3 RS-3 RS-3 RS-3 RS-3 RS-3 RS-3 | 17 WEST ENGLEWOOD 17 WEST ENGLEWOOD 17 WEST ENGLEWOOD 17 WEST ENGLEWOOD 17 CHATHAM 17 GREATER GRAND CROSSING 17 ENGLEWOOD 17 WEST ENGLEWOOD 17 CHATHAM 17 WEST ENGLEWOOD 17 GREATER GRAND CROSSING 17 ENGLEWOOD 17 GREATER GRAND CROSSING 17 WEST ENGLEWOOD | Partially Verified Partially Verified Unverified | | |
| 20-19-323-039-0000 20-19-426-019-0000 20-31-01-048-0000 20-19-422-039-0000 20-20-314-010-0000 20-331-112-002-0000 20-28-311-005-0000 20-28-311-005-0000 20-29-219-036-0000 20-30-205-047-0000 20-30-205-047-0000 20-313-030-0000 20-19-420-004-0000 20-19-430-029-0000 20-19-336-013-0000 20-28-300-012-0000 20-19-410-0000 20-29-313-010-0000 20-313-112-012-0000 20-313-112-012-0000 20-313-112-012-0000 20-31-013-013-01000 20-31-013-010000 20-31-013-010000 20-31-013-010000 20-31-013-010000 20-31-013-010000 20-31-013-010000 20-31-013-010000 20-31-013-010000 20-31-013-010000 20-31-013-010000 20-31-013-010000 20-31-013-010000 20-31-013-010000 20-31-013-010000 20-31-013-010000 20-31-013-010000 20-31-013-010000 20-31-013-010000 20-31-013-010000 20-31-013-010000 20-31-013-010000 20-31-013-010000 20-31-013-010000 20-31-013-010000 20-31-013-010000 20-31-013-010000 20-31-010000 20-31-010000 20-31-010000 | 7043 S WOLCOTT AVE 7358 S SEELEY AVE 6938 S MARSHFIELD AVE 6938 S MARSHFIELD AVE 6938 S MARSHFIELD AVE 6938 S MARSHFIELD AVE 6827 S THROOP ST 523 W 80TH ST 7600 S NORMAL AVE 7302 S MORGAN ST 6756 S RACINE AVE 7114 S PAULINA ST 7158 S WINCHESTER AVE 1751 W 69TH ST 7645 S HALSTED ST 7024 S MARSHFIELD AVE 2025 W 70TH ST 7735 S STEWART AVE 1253 W MARQUETTE RD 1842 W 69TH ST 6920 S PAULINA ST 8047 S PARNELL AVE 1823 W 69TH ST 7614 S HALSTED ST 7735 S FIELDING AVE 7314 S PEORIA ST 7735 S FIELDING AVE 7314 S PEORIA ST 7735 S FIELDING AVE 7314 S PEORIA ST 6944 S PAULINA ST 6944 S PAULINA ST 6944 S PAULINA ST 6945 S FIEWART AVE 7708 S STEWART AVE 7708 S STEWART AVE 7708 S STEWART AVE 7708 S STEWART AVE 7709 S HERMITAGE AVE 7709 S HERMITAGE AVE 7709 S HERMITAGE AVE 7709 S HERMITAGE AVE 7709 S MARSHFIELD AVE 7708 S MARSHFIELD AVE 7709 S MARSHFIELD AVE | Owned by City | RS-3 RS-3 RS-3 RS-3 RS-3 RS-3 RS-3 RS-2 RS-2 RS-2 RS-3 B1-2 RS-3 RS-3 RS-3 RS-3 RS-3 RS-3 RS-3 RS-3 | 17 WEST ENGLEWOOD 17 WEST ENGLEWOOD 17 WEST ENGLEWOOD 17 WEST ENGLEWOOD 17 CHATHAM 17 GREATER GRAND CROSSING 17 ENGLEWOOD 17 WEST ENGLEWOOD 18 WEST ENGLEWOOD 19 WEST ENGLEWOOD 17 WEST ENGLEWOOD 17 WEST ENGLEWOOD 17 WEST ENGLEWOOD 18 WEST ENGLEWOOD 17 WEST ENGLEWOOD 17 WEST ENGLEWOOD 17 WEST ENGLEWOOD 18 WEST ENGLEWOOD 19 WEST ENGLEWOOD 17 WEST ENGLEWOOD 17 WEST ENGLEWOOD 18 WEST ENGLEWOOD 19 WEST ENGLEWOOD 17 WEST ENGLEWOOD 17 WEST ENGLEWOOD 17 WEST ENGLEWOOD 18 WEST ENGLEWOOD 19 WEST ENGLEWOOD 19 WEST ENGLEWOOD 17 WEST ENGLEWOOD | Partially Verified Partially Verified Unverified | | |
| 20-19-323-039-0000 20-19-426-019-0000 20-31-01-048-0000 20-19-422-039-0000 20-20-314-010-0000 20-28-311-005-0000 20-28-311-005-0000 20-28-311-005-0000 20-28-310-0000 20-30-205-047-0000 20-30-205-047-0000 20-313-030-0000 20-313-030-0000 20-28-310-0000 20-19-420-004-0000 20-19-430-029-0000 20-19-430-029-0000 20-19-430-0000 20-19-430-0000 20-28-310-0000 20-33-3112-012-0000 20-31-312-012-0000 20-31-310-0000 20-31-310-0000 20-31-310-0000 20-31-3112-012-0000 20-31-310-0000 20-31-326-0000 20-32-320-0000 20-32-320-0000 20-32-320-0000 20-32-320-0000 20-31-336-0000 20-31-336-0000 20-31-326-0000 20-31-326-0000 20-31-326-0000 20-31-326-0000 20-31-326-0000 20-31-326-0000 20-31-326-0000 20-31-326-0000 20-31-326-0000 20-31-326-0000 20-31-326-0000 20-31-326-0000 20-31-326-0000 20-31-326-0000 20-31-326-0000 20-31-326-0000 20-31-326-00000 20-31-326-0000 20-31-326-0000 20-31-326-0000 20-31-326-0000 20-31-326-0000 20-31-326-0000 20-31-326-0000 20-31-326-0000 20-31-326-0000 20-31-326-0000 20-31-326-0000 20-31-326-0000 20-31-326-0000 20-31-326-0000 20-31-326-0000 20-31-326-0000 20-31-326-0000 20-31-326-0000 20-31-326-0000 20-31-326-0000 20-31-326-0000 20-31-326-0000 20-31-326-0000 20-31-326-0000 20-31-326-0000 20-31-326-0000 20-31-326-0000 20-31-326-0000 20-31-326-0000 20-31-326-0000 20-31-326-0000 20-31-326-0000 20-31-326-0000 20-31-326-00000 20-31-326-0000 20-31-326-0000 20-31-326-0000 20-31-326-0000 20-31-326-0000 20-31-326-0000 20-31-326-0000 20-31-326-0000 20-31-326-0000 20-31-326-0000 20-31-326-0000 20-31-326-0000 20-31-326-0000 20-31-326-0000 20-31-326-0000 20-31-326-0000 20-31-326-00000 | 7043 S WOLCOTT AVE 7358 S SEELEY AVE 6938 S MARSHFIELD AVE 6938 S MARSHFIELD AVE 6938 S MARSHFIELD AVE 6938 S MORTH ST 7600 S NORMAL AVE 7302 S MORGAN ST 6756 S RACINE AVE 7114 S PAULINA ST 7158 S WINCHESTER AVE 1751 W 69TH ST 7545 S HALSTED ST 7024 S MARSHFIELD AVE 2025 W 70TH ST 7735 S STEWART AVE 1253 W MARQUETTE RD 1842 W 69TH ST 6920 S PAULINA ST 8047 S PARNELL AVE 1823 W 69TH ST 7614 S HALSTED ST 7735 S FIELDING AVE 7314 S POENIA ST 7614 S HALSTED ST 7735 S FIELDING AVE 7314 S PEORIA ST 7735 S FIELDING AVE 7314 S PEORIA ST 7735 S FIELDING AVE 7314 S PEORIA ST 7735 S HERMITAGE 812 S LOOMIS BLVD 7002 S MARSHFIELD AVE 7708 S STEWART AVE 7708 S STEWART AVE 7709 S HERMITAGE AVE 7709 S HERMITAGE AVE 7709 S HERMITAGE AVE 7709 S HERMITAGE AVE 7709 S MARSHFIELD AVE 7708 S MARSHFIELD AVE 7709 S MARSHFIELD A | Owned by City | RS-3 RS-3 RS-3 RS-3 RS-3 RS-3 RS-3 RS-2 RS-2 RS-2 RS-3 B1-2 RS-3 RS-3 RS-3 RS-3 RS-3 RS-3 RS-3 RS-3 | 17 WEST ENGLEWOOD 17 WEST ENGLEWOOD 17 WEST ENGLEWOOD 17 WEST ENGLEWOOD 17 CHATHAM 17 GREATER GRAND CROSSING 17 ENGLEWOOD 17 WEST ENGLEWOOD 17 WEST ENGLEWOOD 17 WEST ENGLEWOOD 17 WEST ENGLEWOOD 18 WEST ENGLEWOOD 19 WEST ENGLEWOOD 17 WEST ENGLEWOOD 17 WEST ENGLEWOOD 18 WEST ENGLEWOOD 19 WEST ENGLEWOOD 17 WEST ENGLEWOOD 17 WEST ENGLEWOOD 17 WEST ENGLEWOOD 18 WEST ENGLEWOOD 19 WEST ENGLEWOOD 17 WEST ENGLEWOOD 17 WEST ENGLEWOOD 18 WEST ENGLEWOOD 19 WEST ENGLEWOOD 17 WEST ENGLEWOOD 17 WEST ENGLEWOOD 18 WEST ENGLEWOOD 19 WEST ENGLEWOOD 19 WEST ENGLEWOOD 17 GREATER GRAND CROSSING 19 GREATER GRAND CROSSING 19 GREATER GRAND CROSSING | Partially Verified Partially Verified Unverified | | |
| 20-19-323-039-0000 20-19-426-019-0000 20-19-426-019-0000 20-30-121-048-0000 20-19-422-039-0000 20-20-314-010-0000 20-331-112-002-0000 20-28-311-005-0000 20-29-219-036-0000 20-30-205-047-0000 20-30-205-047-0000 20-30-205-047-0000 20-313-030-0000 20-28-300-012-0000 20-19-430-029-0000 20-19-431-0000 20-28-314-007-0000 20-19-421-0000 20-19-421-0000 20-19-421-0000 20-19-421-0000 20-29-218-0000 20-29-218-0000 20-29-318-018-0000 20-29-318-018-0000 20-29-318-018-0000 20-29-318-018-0000 20-29-318-018-0000 20-29-318-018-0000 20-29-318-018-0000 20-29-318-018-0000 20-29-318-018-0000 20-29-318-018-0000 20-29-318-018-0000 20-29-318-018-0000 20-29-318-018-0000 20-29-318-018-0000 20-29-318-018-0000 20-29-318-018-0000 20-29-318-018-0000 20-29-318-018-0000 20-19-426-036-0000 20-19-426-036-0000 20-19-426-036-0000 20-19-426-036-0000 20-19-426-036-0000 20-19-426-036-0000 20-19-428-038-0000 20-19-428-038-0000 20-19-428-038-0000 20-19-428-038-0000 20-19-428-038-0000 20-19-428-038-0000 20-19-428-038-0000 20-19-428-038-0000 20-19-428-038-0000 20-28-318-024-0000 20-28-318-024-0000 20-28-318-024-0000 20-28-319-012-0000 20-28-319-012-0000 | 7043 S WOLCOTT AVE 7358 S SEELEY AVE 6338 S MARSHFIELD AVE 6827 S THROOP ST 7600 S NORMAL AVE 7302 S MORGAN ST 6756 S RACINE AVE 7314 S PAULINA ST 7158 S WINCHESTER AVE 7114 S PAULINA ST 7158 S WINCHESTER AVE 7151 W 69TH ST 6830 S THROOP ST 7545 S HALSTED ST 7024 S MARSHFIELD AVE 2025 W 70TH ST 7735 S STEWART AVE 1253 W MARQUETTE RD 1842 W 69TH ST 6920 S PAULINA ST 6920 S PAULINA ST 8047 S PARRHEL AVE 1823 W 69TH ST 7406 S PEORIA ST 7406 S PEORIA ST 7458 S FIELDING AVE 7314 S PEORIA ST 1650 W 71ST ST 6812 S LOOMIS BLVD 7028 S MARSHFIELD AVE 7039 S HERMITAGE AVE 7002 S HONORE ST 2012 W 70TH PL 2118 W 69TH ST 7230 S MARSHFIELD AVE 7002 S HONORE ST 2012 W 70TH PL 2118 W 69TH PL 2118 W 69TH PL 2118 W 69TH PL 2112 W 69TH PL 2112 W 69TH PL 2112 W 69TH PL 2112 W 69TH ST 7230 S MARSHFIELD AVE 7002 S MARSHFIELD AVE 7003 S MARSHFIELD AVE 7704 S STEWART AVE 7705 S STEWART AVE 7705 S STEWART AVE 7706 S STEWART AVE 7707 S STEWART AVE 7708 S STEWART AVE 7709 S STEWART AVE 7701 S NORMAL AVE 7725 S NORMAL AVE 7726 S NORMAL AVE 1260 W 73RD ST | Owned by City | RS-3 RS-3 RS-3 RS-3 RS-3 RS-3 RS-3 RS-3 | 17 WEST ENGLEWOOD 17 WEST ENGLEWOOD 17 WEST ENGLEWOOD 17 WEST ENGLEWOOD 17 CHATHAM 17 GREATER GRAND CROSSING 17 ENGLEWOOD 17 WEST ENGLEWOOD 17 CHATHAM 17 WEST ENGLEWOOD 18 GREATER GRAND CROSSING 17 WEST ENGLEWOOD 19 GREATER GRAND CROSSING 17 WEST ENGLEWOOD 17 GREATER GRAND CROSSING 17 ENGLEWOOD 17 GREATER GRAND CROSSING 17 ENGLEWOOD 17 GREATER GRAND CROSSING 17 WEST ENGLEWOOD 17 GREATER GRAND CROSSING 17 WEST ENGLEWOOD | Partially Verified Partially Verified Unverified | | |
| 20-19-323-039-0000 20-19-426-019-0000 20-19-421-048-0000 20-19-422-039-0000 20-20-314-010-0000 20-23-311-002-0000 20-28-311-002-0000 20-28-311-005-0000 20-30-205-047-0000 20-30-205-047-0000 20-30-205-047-0000 20-31-3030-0000 20-19-420-004-0000 20-19-430-029-0000 20-19-430-029-0000 20-19-430-029-0000 20-19-431-025-0000 20-19-431-025-0000 20-19-431-025-0000 20-19-431-025-0000 20-29-318-011-0000 20-29-318-011-0000 20-29-318-010-0000 20-29-318-010-0000 20-29-318-010-0000 20-29-318-010-0000 20-29-318-010-0000 20-29-318-010-0000 20-29-318-010-0000 20-29-318-010-0000 20-29-318-010-0000 20-29-318-010-0000 20-29-318-010-0000 20-29-318-010-0000 20-29-318-010-0000 20-29-318-010-0000 20-29-318-010-0000 20-39-318-010-0000 20-39-318-010-0000 20-39-318-010-0000 20-39-318-010-0000 20-39-318-010-0000 20-39-318-010-0000 20-39-318-010-0000 20-39-318-010-0000 20-39-318-010-0000 20-39-318-010-0000 20-39-318-010-0000 20-39-318-010-0000 20-39-318-010-0000 20-39-318-010-0000 20-39-318-010-0000 20-39-318-010-0000 20-39-318-010-0000 20-39-318-010-0000 20-39-318-010-0000 20-39-318-010-0000 20-39-318-010-0000 20-39-318-010-0000 20-39-318-010-0000 20-39-318-010-0000 20-39-318-010-0000 20-39-318-010-0000 20-39-318-010-0000 20-39-318-010-0000 20-39-318-010-0000 20-39-318-010-0000 20-39-318-010-0000 20-39-318-010-0000 20-39-318-010-0000 20-39-318-010-0000 20-39-318-010-0000 20-39-318-010-0000 20-39-318-010-0000 20-39-318-010-0000 20-39-318-010-0000 20-39-318-010-0000 20-39-318-010-0000 20-39-318-010-0000 20-39-318-010-0000 20-39-318-010-0000 20-39-318-010-0000 20-39-318-010-0000 20-39-318-010-0000 20-39-318-010-0000 20-39-318-010-0000 20-39-318-010-0000 20-39-318-010-0000 20-39-318-010-0000 20-39-318-010-0000 20-39-318-010-0000 20-39-318-010-0000 20-39-318-010-0000 20-39-318-010-0000 20-39-318-010-0000 20-39-318-010-0000 | 7043 S WOLCOTT AVE 7358 S SEELEY AVE 6338 S MARSHFIELD AVE 6827 S THROOP ST 523 W 80TH ST 7600 S NORMAL AVE 7302 S MORGAN ST 6756 S RACINE AVE 7314 S PAULINA ST 7158 S WINCHESTER AVE 7114 S PAULINA ST 7158 S WINCHESTER AVE 7151 W 69TH ST 6830 S THROOP ST 7545 S HALSTED ST 7024 S MARSHFIELD AVE 2025 W 70TH ST 7735 S STEWART AVE 12253 W MARQUETTE RD 1842 W 69TH ST 6920 S PAULINA ST 6920 S PAULINA ST 7614 S HALSTED ST 7623 S FIELDING AVE 1823 W 69TH ST 7634 S PEORIA ST 1650 W 71ST ST 6944 S PAULINA ST 6812 S LOOMIS BLVD 7028 S MARSHFIELD AVE 708 S STEWART AVE 7093 S HERMITAGE AVE 7002 S HONORE ST 2011 W 70TH PL 2115 W 69TH ST 1241 W 74TH ST 7230 S MARSHFIELD AVE 6800 S WINCHESTER AVE 7714 S NORMAL AVE 1422 S PEORIA ST 7751 S NORMAL AVE 1426 W 738D ST 1711 W 69TH ST | Owned by City | RS-3 RS-3 RS-3 RS-3 RS-3 RS-3 RS-3 RS-2 RS-2 RS-3 B1-2 RS-3 RS-3 RS-3 RS-3 RS-3 RS-3 RS-3 RS-3 | 17 WEST ENGLEWOOD 17 CHATHAM 17 GREATER GRAND CROSSING 17 ENGLEWOOD 17 WEST ENGLEWOOD 17 CHATHAM 17 WEST ENGLEWOOD 17 CHATHAM 17 WEST ENGLEWOOD 17 GREATER GRAND CROSSING 17 ENGLEWOOD 17 WEST ENGLEWOOD 17 GREATER GRAND CROSSING 17 ENGLEWOOD 17 GREATER GRAND CROSSING 17 ENGLEWOOD 17 WEST ENGLEWOOD 17 GREATER GRAND CROSSING 17 WEST ENGLEWOOD | Partially Verified Partially Verified Unverified | | |
| 20-19-323-039-0000 20-19-426-019-0000 20-19-426-019-0000 20-30-121-048-0000 20-19-422-039-0000 20-20-314-010-0000 20-331-112-002-0000 20-28-311-005-0000 20-29-219-036-0000 20-30-205-047-0000 20-30-205-047-0000 20-30-205-047-0000 20-313-030-0000 20-28-300-012-0000 20-19-430-029-0000 20-19-431-0000 20-28-314-007-0000 20-19-421-0000 20-19-421-0000 20-19-421-0000 20-19-421-0000 20-29-218-0000 20-29-218-0000 20-29-318-018-0000 20-29-318-018-0000 20-29-318-018-0000 20-29-318-018-0000 20-29-318-018-0000 20-29-318-018-0000 20-29-318-018-0000 20-29-318-018-0000 20-29-318-018-0000 20-29-318-018-0000 20-29-318-018-0000 20-29-318-018-0000 20-29-318-018-0000 20-29-318-018-0000 20-29-318-018-0000 20-29-318-018-0000 20-29-318-018-0000 20-29-318-018-0000 20-19-426-036-0000 20-19-426-036-0000 20-19-426-036-0000 20-19-426-036-0000 20-19-426-036-0000 20-19-426-036-0000 20-19-428-038-0000 20-19-428-038-0000 20-19-428-038-0000 20-19-428-038-0000 20-19-428-038-0000 20-19-428-038-0000 20-19-428-038-0000 20-19-428-038-0000 20-19-428-038-0000 20-28-318-024-0000 20-28-318-024-0000 20-28-318-024-0000 20-28-319-012-0000 20-28-319-012-0000 | 7043 S WOLCOTT AVE 7358 S SEELEY AVE 6338 S MARSHFIELD AVE 6827 S THROOP ST 7600 S NORMAL AVE 7302 S MORGAN ST 6756 S RACINE AVE 7314 S PAULINA ST 7158 S WINCHESTER AVE 7114 S PAULINA ST 7158 S WINCHESTER AVE 7151 W 69TH ST 6830 S THROOP ST 7545 S HALSTED ST 7024 S MARSHFIELD AVE 2025 W 70TH ST 7735 S STEWART AVE 1253 W MARQUETTE RD 1842 W 69TH ST 6920 S PAULINA ST 6920 S PAULINA ST 8047 S PARRHEL AVE 1823 W 69TH ST 7406 S PEORIA ST 7406 S PEORIA ST 7458 S FIELDING AVE 7314 S PEORIA ST 1650 W 71ST ST 6812 S LOOMIS BLVD 7028 S MARSHFIELD AVE 7039 S HERMITAGE AVE 7002 S HONORE ST 2012 W 70TH PL 2118 W 69TH ST 7230 S MARSHFIELD AVE 7002 S HONORE ST 2012 W 70TH PL 2118 W 69TH PL 2118 W 69TH PL 2118 W 69TH PL 2112 W 69TH PL 2112 W 69TH PL 2112 W 69TH PL 2112 W 69TH ST 7230 S MARSHFIELD AVE 7002 S MARSHFIELD AVE 7003 S MARSHFIELD AVE 7704 S STEWART AVE 7705 S STEWART AVE 7705 S STEWART AVE 7706 S STEWART AVE 7707 S STEWART AVE 7708 S STEWART AVE 7709 S STEWART AVE 7701 S NORMAL AVE 7725 S NORMAL AVE 7726 S NORMAL AVE 1260 W 73RD ST | Owned by City | RS-3 RS-3 RS-3 RS-3 RS-3 RS-3 RS-3 RS-3 | 17 WEST ENGLEWOOD 17 WEST ENGLEWOOD 17 WEST ENGLEWOOD 17 WEST ENGLEWOOD 17 CHATHAM 17 GREATER GRAND CROSSING 17 ENGLEWOOD 17 WEST ENGLEWOOD 17 CHATHAM 17 WEST ENGLEWOOD 18 GREATER GRAND CROSSING 17 WEST ENGLEWOOD 19 GREATER GRAND CROSSING 17 WEST ENGLEWOOD 17 GREATER GRAND CROSSING 17 ENGLEWOOD 17 GREATER GRAND CROSSING 17 ENGLEWOOD 17 GREATER GRAND CROSSING 17 WEST ENGLEWOOD 17 GREATER GRAND CROSSING 17 WEST ENGLEWOOD | Partially Verified Partially Verified Unverified | | |
| 20-19-323-039-0000 20-19-426-019-0000 20-31-01-048-0000 20-19-422-039-0000 20-20-314-010-0000 20-28-311-005-0000 20-28-311-005-0000 20-28-311-005-0000 20-29-219-036-0000 20-30-200-046-0000 20-19-420-004-0000 20-19-420-004-0000 20-19-430-029-0000 20-19-336-013-0000 20-28-310-0000 20-19-410-042-0000 20-19-410-042-0000 20-19-410-0000 20-19-410-0000 20-19-410-0000 20-19-410-0000 20-19-410-0000 20-19-410-0000 20-19-410-0000 20-19-410-0000 20-19-410-0000 20-19-410-0000 20-19-410-0000 20-19-421-0000 20-19-430-038-0000 20-19-430-038-0000 20-19-430-038-0000 20-19-430-038-0000 20-19-430-038-0000 20-19-430-038-0000 20-19-430-038-0000 20-19-430-038-0000 20-19-430-038-0000 20-19-430-038-0000 20-19-430-038-0000 20-19-430-038-0000 20-19-430-038-0000 20-19-430-038-0000 20-19-336-041-0000 20-19-336-041-0000 20-19-336-041-0000 20-19-336-041-0000 20-19-336-041-0000 20-19-336-041-0000 20-19-430-0000 20-19-430-0000 20-19-430-0000 20-19-430-0000 20-19-430-0000 20-19-430-0000 20-19-430-0000 20-19-430-0000 20-19-430-0000 20-19-430-0000 20-19-430-0000 20-19-430-0000 20-19-430-0000 20-19-430-0000 20-19-430-0000 20-19-430-0000 20-19-430-0000 20-19-430-0000 20-19-430-0000 20-19-430-0000 20-19-430-0000 20-19-430-0000 20-19-430-0000 20-19-430-0000 20-19-430-0000 20-19-430-0000 20-19-430-0000 20-19-430-0000 20-19-430-0000 20-19-430-0000 20-19-430-00000 20-19-430-0000 20-19-430-0000 20-19-430-0000 20-19-430-0000 20-19-430-0000 20-19-430-0000 20-19-430-0000 20-19-430-0000 20-19-430-0000 20-19-430-0000 20-19-430-0000 20-19-430-0000 20-19-430-0000 20-19-430-0000 20-19-430-0000 20-19-430-0000 20-19-430-00000 20-19-430-0000 20-19-430-0000 20-19-430-0000 20-19-430-0000 20-19-430-0000 20-19-430-0000 | 7043 S WOLCOTT AVE 7358 S SEELEY AVE 6938 S MARSHFIELD AVE 6938 S MARSHFIELD AVE 6932 S T HROOP ST 7600 S NORMAL AVE 7302 S MORGAN ST 6756 S RACINE AVE 7114 S PAULINA ST 7158 S WINCHESTER AVE 1751 W 69TH ST 6830 S THROOP ST 7645 S HALSTED ST 7024 S MARSHFIELD AVE 2025 W 70TH ST 7024 S MARSHFIELD AVE 2025 W 70TH ST 7035 S STEWART AVE 1253 W MARQUETTE RD 1842 W 69TH ST 6920 S PAULINA ST 8047 S PARNELL AVE 1823 W 69TH ST 1614 S HALSTED ST 1743 W 69TH ST 1743 W 69TH ST 1650 W 71ST ST 1650 W 71ST ST 6812 S LOOMIS BLVD 7028 S MARSHFIELD AVE 7039 S HERMITAGE AVE 7039 S MARSHFIELD AVE 7114 S W 69TH PL 1218 W 69TH PL 1218 W 69TH PL 1218 W 69TH PL 1218 W 69TH ST 1241 W 74TH ST 1230 S MARSHFIELD AVE 6800 S WINCHESTER AVE 7142 S PORMAL AVE 1260 W 73RD ST 1711 W 69TH ST 6818 S ELLZABETH ST | Owned by City Ow | RS-3 RS-3 RS-3 RS-3 RS-3 RS-3 RS-3 RS-3 | 17 WEST ENGLEWOOD 17 WEST ENGLEWOOD 17 WEST ENGLEWOOD 17 CHATHAM 17 GREATER GRAND CROSSING 17 ENGLEWOOD 17 WEST ENGLEWOOD 17 CHATHAM 17 WEST ENGLEWOOD 17 GREATER GRAND CROSSING 17 ENGLEWOOD 17 GREATER GRAND CROSSING 17 ENGLEWOOD 17 WEST ENGLEWOOD 17 GREATER GRAND CROSSING 17 ENGLEWOOD 17 GREATER GRAND CROSSING 17 ENGLEWOOD 17 GREATER GRAND CROSSING 17 WEST ENGLEWOOD | Partially Verified Partially Verified Unverified | | |

| 20-20-326-032-0000 | 7040 S BISHOP ST | Owned by City - | RS-3 | 17 WEST ENGLEWOOD | Unverified | |
|--------------------------------------------------------------------------------------------------------------------------------------------------------------------------------------------------------------------------------------------------------------------------------------------------------------------------------------------------------------------------------------------------------------------------------------------------------------------------------------------------------------------|---------------------------------------------------------------------------------------------------------------------------------------------------------------------------------------------------------------------------------------------------------------------------------------------------------------------------------------------------------------------------------------------------------------------------------------------------------------------------------------------------------|-----------------------------------------------------------------------------------------------------------------------------------------------------------------------------------------------------------------------------------------------------------------------------------------------------------------------------------------------------------------------------------------------------------------------------------------------------------------------------------------------------------------------------------------------------------------------------------------------------------------------------------------|------------------------------------------------------------------------------------------------------------------------------------------------------------------------|----------------------------------------------------------------------------------------------------------------------------------------------------------------------------------------------------------------------------------------------------------------------------------------------------------------------------------------------------------------------------------------------------------------------------------------------------------------------------------------------------------------------------------------------------------------|-------------------------------------------------------------------------------------------------------------------------------------------------------------------------------------------------------------------------------------------------------------------------------------------------------------------------------------------------------------------------------------------------------------------------------------------------------------------------------------------|-------------------------|
| 20-20-315-001-0000 | 6801 S ELIZABETH ST | Owned by City - | RS-3 | 17 WEST ENGLEWOOD | Unverified | |
| 20-19-421-007-0000 | 1709 W 69TH ST | Owned by City - | RS-3 | 17 WEST ENGLEWOOD | Unverified | |
| 20-28-318-014-0000 | 7729 S FIELDING AVE | Owned by City - | RT-4 | 17 GREATER GRAND CROSSING | Partially Verified | |
| 20-33-112-038-0000 | 504 W 81ST ST | Owned by City - | RS-3 | 17 CHATHAM | Partially Verified | |
| 20-19-419-003-0000 | 1819 W 69TH ST | Owned by city | RS-3 | 17 WEST ENGLEWOOD | Unverified | - |
| 20-29-123-028-0000 | 1302 W 73RD PL | Owned by City - | RS-2 | 17 WEST ENGLEWOOD | Unverified | - |
| 20-19-421-031-0000 | 6922 S PAULINA ST | Owned by City - | RS-3 | 17 WEST ENGLEWOOD | Partially Verified | |
| 20-28-318-034-0000 | 528 W 78TH ST | Owned by City - | RT-4 | 17 GREATER GRAND CROSSING | Partially Verified | |
| 20-28-414-022-0000 | 7736 S VINCENNES AVE | Owned by City - | C1-2 | 17 GREATER GRAND CROSSING | Unverified | = = |
| 20-19-422-030-0000 | 6920 S MARSHFIELD AVE | Owned by City - | RS-3 | 17 WEST ENGLEWOOD | Unverified | |
| 20-20-310-030-0000 | 6830 S BISHOP ST | Owned by City - | RS-3 | 17 WEST ENGLEWOOD | Unverified | = = |
| 20-19-430-030-0000 | 7024 S MARSHFIELD AVE | Owned by City - | RS-3 | 17 WEST ENGLEWOOD | Unverified | |
| 20-30-200-003-0000 | 1951 W 71ST ST | Owned by City - | RS-2 | 17 WEST ENGLEWOOD | Partially Verified | |
| 20-29-415-025-0000 | 7628 S HALSTED ST | Owned by City - | B1-2 | 17 AUBURN GRESHAM | Partially Verified | = = |
| 20-20-304-040-0000 | 6746 S ADA ST | Owned by City - | RS-3 | 17 WEST ENGLEWOOD | Unverified | = = |
| 20-29-222-027-0000 | 7310 S GREEN ST | Owned by City - | RS-3 | 17 ENGLEWOOD | Partially Verified | |
| 20-33-106-020-0000 | 416 W 79TH PL | Owned by City - | RS-3 | 17 CHATHAM | Unverified | |
| 20-19-419-001-0000 | 1825 W 69TH ST | Owned by City - | RS-3 | 17 WEST ENGLEWOOD | Unverified | - |
| 20-19-420-008-0000 | 1739 W 69TH ST | Owned by City - | RS-3 | 17 WEST ENGLEWOOD | Unverified | _ |
| 20-19-422-038-0000 | 6936 S MARSHFIELD AVE | Owned by City - | RS-3 | 17 WEST ENGLEWOOD | Partially Verified | _ |
| 20-29-218-025-0000 | 7300 S CARPENTER ST | Owned by City - | RS-3 | 17 ENGLEWOOD | Partially Verified | _ |
| 20-33-112-046-0000 | 513 W 80TH ST | Owned by City - | RS-3 | 17 CHATHAM | Unverified | _ |
| 20-19-412-044-0000 | 1734 W 69TH ST | Owned by City - | RS-3 | 17 WEST ENGLEWOOD | Unverified | _ |
| 20-19-420-005-0000 | 1745 W 69TH ST | Owned by City - | RS-3 | 17 WEST ENGLEWOOD | Unverified | |
| 20-19-412-041-0000 | 1740 W 69TH ST | Owned by City - | RS-3 | 17 WEST ENGLEWOOD | | |
| | | | | | Partially Verified | - |
| 20-19-425-028-0000 | 7012 S WOLCOTT AVE | Owned by City - | RS-3 | 17 WEST ENGLEWOOD | Partially Verified | - |
| 20-19-413-043-0000 | 1706 W 69TH ST | Owned by City - | RS-3 | 17 WEST ENGLEWOOD | Partially Verified | |
| 20-19-412-019-0000 | 6800 S HERMITAGE AVE | Owned by City - | RS-3 | 17 WEST ENGLEWOOD | Unverified | |
| 20-19-408-042-0000 | 1934 W 69TH ST | Owned by City - | RS-3 | 17 WEST ENGLEWOOD | Unverified | |
| 20-29-126-011-0000 | 1447 W 73RD PL | Owned by City - | RS-2 | 17 WEST ENGLEWOOD | Partially Verified | |
| 20-28-332-023-0000 | 7832 S STEWART AVE | Owned by City - | RT-4 | 17 GREATER GRAND CROSSING | Partially Verified | = = |
| 20-29-219-045-0000 | 7324 S MORGAN ST | Owned by City - | RS-3 | 17 ENGLEWOOD | Unverified | |
| 20-19-412-040-0000 | 1738 W 69TH ST | Owned by City - | RS-3 | 17 WEST ENGLEWOOD | Partially Verified | |
| 20-19-415-039-0000 | 6842 S ASHLAND AVE | Owned by City - | B3-2 | 17 WEST ENGLEWOOD | Partially Verified | |
| 20-28-320-005-0000 | 7715 S EGGLESTON AVE | Owned by City - | RT-4 | 17 GREATER GRAND CROSSING | Unverified | = = |
| 20-19-418-006-0000 | 1845 W 69TH ST | Owned by City - | RS-3 | 17 WEST ENGLEWOOD | Unverified | = = |
| 20-19-422-011-0000 | 6911 S PAULINA ST | Owned by City - | RS-3 | 17 WEST ENGLEWOOD | Unverified | |
| 20-29-420-019-0000 | 7714 S SANGAMON ST | Owned by City - | RS-3 | 17 AUBURN GRESHAM | Partially Verified | - |
| 20-19-416-005-0000 | 6921 S DAMEN AVE | Owned by City - | RS-3 | 17 WEST ENGLEWOOD | Unverified | _ |
| 20-20-310-021-0000 | 6806 S BISHOP ST | Owned by City - | RS-3 | 17 WEST ENGLEWOOD | Unverified | _ |
| 20-19-323-041-0000 | 6948 S BELL AVE | Owned by City - | RS-2 | 17 CHICAGO LAWN | Unverified | _ |
| 20-19-421-010-0000 | 1701 W 69TH ST | Owned by City - | RS-3 | 17 WEST ENGLEWOOD | Unverified | _ |
| 20-19-420-009-0000 | 1735 W 69TH ST | Owned by City - | RS-3 | 17 WEST ENGLEWOOD | Unverified | |
| 20-19-420-007-0000 | 1741 W 69TH ST | Owned by City - | RS-3 | 17 WEST ENGLEWOOD | Unverified | |
| | 516 W 81ST ST | | RS-3 | 17 CHATHAM | | |
| 20-33-112-044-0000 | | Owned by City - | | | Partially Verified | - |
| 20-19-421-017-0000 | 6933 S HERMITAGE AVE | Owned by City - | RS-3 | 17 WEST ENGLEWOOD | Partially Verified | |
| 20-19-414-034-0000 | 6844 S MARSHFIELD AVE | Owned by City - | RS-3 | 17 WEST ENGLEWOOD | Unverified | |
| 20-19-421-009-0000 | 1705 W 69TH ST | Owned by City - | RS-3 | 17 WEST ENGLEWOOD | Unverified | |
| 20-19-422-029-0000 | 6918 S MARSHFIELD AVE | Owned by City - | RS-3 | 17 WEST ENGLEWOOD | Unverified | |
| 20-20-315-016-0000 | 6841 S ELIZABETH ST | Owned by City - | RS-3 | 17 WEST ENGLEWOOD | Unverified | |
| 20-30-206-027-0000 | 7116 S MARSHFIELD AVE | Owned by City - | RS-2 | 17 WEST ENGLEWOOD | Unverified | = = |
| 19-25-214-029-0000 | 7228 S ARTESIAN AVE | Owned by City - | RS-3 | 18 CHICAGO LAWN | Unverified | |
| 19-36-227-047-0000 | 2540 W 82ND PL | Owned by City - | RS-2 | 18 ASHBURN | Unverified | |
| 19-25-205-004-0000 | 2517 W 71ST ST | Owned by City - | B3-1 | 18 CHICAGO LAWN | Unverified | |
| 20-31-318-001-0000 | 8500 S HOYNE AVE | Owned by City - | RS-2 | 18 AUBURN GRESHAM | Unverified | |
| 20-30-101-019-0000 | 7135 S CLAREMONT AVE | Owned by City - | RS-2 | 18 CHICAGO LAWN | Unverified | = = |
| 19-36-223-033-0000 | 8130 S WESTERN AVE | Owned by City - | B1-1 | 18 ASHBURN | Unverified | = = |
| 19-35-206-027-0000 | 3245 W COLUMBUS AVE | Owned by City - | M1-1 | 18 ASHBURN | Partially Verified | 6/23/1959 - |
| 19-25-206-033-0000 | 7134 S ARTESIAN AVE | Owned by City - | RS-3 | 18 CHICAGO LAWN | Verified | 10/31/2016 - |
| 19-36-223-039-0000 | 8146 S WESTERN AVE | Owned by City - | B1-1 | 18 ASHBURN | Unverified | - |
| 19-35-206-026-0000 | 3253 W COLUMBUS AVE | Owned by City - | M1-1 | 18 ASHBURN | Unverified | |
| 20-30-300-003-0000 | 7520 S CLAREMONT AVE | Owned by City Y | PMD13 | 18 ASHBURN | Partially Verified | - |
| 20-30-102-013-0000 | 7121 S OAKLEY AVE | Owned by City - | RS-2 | 18 CHICAGO LAWN | Unverified | _ |
| 20-30-314-002-0000 | 2151 W 78TH ST | Owned by City - | RS-2 | 18 AUBURN GRESHAM | Unverified | _ |
| 20-31-120-008-0000 | 8124 S HOYNE AVE | Owned by City - | M1-1 | 18 AUBURN GRESHAM | Unverified | _ |
| 19-25-206-037-0000 | 7146 S ARTESIAN AVE | Owned by City - | RS-3 | 18 CHICAGO LAWN | Unverified | _ |
| 19-34-303-001-0000 | 4447 W 84TH ST | Owned by City - | RS-2 | 18 ASHBURN | Unverified | |
| 19-35-128-036-0000 | 3620 W 83RD ST | Owned by City - | M1-1 | 18 ASHBURN | Unverified | |
| 19-35-312-011-0000 | 3746 W 84TH PL | Owned by City - | RS-2 | 18 ASHBURN | Unverified | |
| 19-36-101-045-0000 | 7911 S TROY ST | Owned by City - | RS-3 | 18 ASHBURN | Unverified | |
| 19-35-313-009-0000 | 8408 S LAWNDALE AVE | Owned by City - | RS-2 | 18 ASHBURN | Unverified | _ |
| 19-34-301-006-0000 | 4446 W 84TH ST | Owned by City - | RS-2 | 18 ASHBURN | | |
| 19-25-320-010-0000 | 2949 W 77TH ST | Owned by City - | RS-2 | 18 ASHBURN | Unverified | _ |
| 19-35-128-035-0000 | 3622 W 83RD ST | Owned by City - | RS-2 | 18 ASHBURN | Unverified | _ |
| 19-35-312-012-0000 | | , -, -, | | | | _ |
| | | Owned by City - | RS-2 | | | |
| | 3746 W 84TH PL | Owned by City - | RS-2 RS-1 | 18 ASHBURN | Unverified Unverified | |
| 25-06-501-003-0000 | 3746 W 84TH PL 9415 S CHARLES ST | Owned by City - | RS-1 | 18 ASHBURN 19 BEVERLY | Unverified | |
| 25-06-501-003-0000 25-18-419-009-0000 | 3746 W 84TH PL 9415 S CHARLES ST 11059 S HOMEWOOD AVE | Owned by City - Owned by City - | RS-1 B3-2 | 18 ASHBURN 19 BEVERLY 19 MORGAN PARK | Unverified Unverified | - |
| 25-06-501-003-0000 25-18-419-009-0000 25-19-202-013-0000 | 3746 W 84TH PL 9415 S CHARLES ST 11059 S HOMEWOOD AVE 11226 S VINCENNES AVE | Owned by City - Owned by City - Owned by City - | RS-1 B3-2 B3-1 | 18 ASHBURN 19 BEVERLY 19 MORGAN PARK 19 MORGAN PARK | Unverified Unverified Partially Verified | |
| 25-06-501-003-0000 25-18-419-009-0000 25-19-202-013-0000 25-19-202-011-0000 | 3746 W 84TH PL 9415 S CHARLES ST 11059 S HOMEWOOD AVE 11226 S VINCENNES AVE 11222 S VINCENNES AVE | Owned by City - Owned by City - Owned by City - Owned by City - | RS-1 B3-2 B3-1 B3-1 | 18 ASHBURN 19 BEVERLY 19 MORGAN PARK 19 MORGAN PARK 19 MORGAN PARK | Unverified Unverified Partially Verified Partially Verified | - - - |
| 25-06-501-003-0000 25-18-419-009-0000 25-19-202-013-0000 25-19-202-011-0000 25-19-202-008-0000 | 3746 W 84TH PL 9415 S CHARLES ST 11059 S HOMEWOOD AVE 11226 S VINCENNES AVE 11222 S VINCENNES AVE 11216 S VINCENNES AVE | Owned by City - | RS-1 B3-2 B3-1 B3-1 B3-1 | 18 ASHBURN 19 BEVERLY 19 MORGAN PARK 19 MORGAN PARK 19 MORGAN PARK 19 MORGAN PARK | Unverified Unverified Partially Verified Partially Verified Partially Verified | - - - - |
| 25-06-501-003-0000 25-18-419-009-0000 25-19-202-013-0000 25-19-202-011-0000 25-19-202-008-0000 25-19-202-014-0000 | 3746 W 84TH PL 9415 S CHARLES ST 11059 S HOMEWOOD AVE 11226 S VINCENNES AVE 11222 S VINCENNES AVE 11216 S VINCENNES AVE 11228 S VINCENNES AVE | Owned by City - | RS-1 B3-2 B3-1 B3-1 B3-1 RS-3 | 18 ASHBURN 19 BEVERLY 19 MORGAN PARK 19 MORGAN PARK 19 MORGAN PARK 19 MORGAN PARK 19 MORGAN PARK | Unverified Unverified Partially Verified Partially Verified Partially Verified Partially Verified | |
| 25-06-501-003-0000 25-18-419-009-0000 25-19-202-013-0000 25-19-202-011-0000 25-19-202-008-0000 25-19-202-014-0000 25-17-316-002-0000 | 3746 W 84TH PL 9415 S CHARLES ST 11059 S HOMEWOOD AVE 11226 S VINCENNES AVE 11222 S VINCENNES AVE 11216 S VINCENNES AVE 11218 S VINCENNES AVE 10900 S VINCENNES AVE | Owned by City - | RS-1 B3-2 B3-1 B3-1 B3-1 RS-3 PD 433 | 18 ASHBURN 19 BEVERLY 19 MORGAN PARK | Unverified Unverified Partially Verified Partially Verified Partially Verified Partially Verified Partially Verified | |
| 25-06-501-003-0000 25-18-419-009-0000 25-19-202-013-0000 25-19-202-011-0000 25-19-202-008-0000 25-19-202-014-0000 25-17-316-002-0000 25-17-316-002-0000 | 3746 W 84TH PL 9415 S CHARLES ST 11059 S HOMEWOOD AVE 11226 S VINCENNES AVE 11222 S VINCENNES AVE 11216 S VINCENNES AVE 11228 S VINCENNES AVE 11228 S VINCENNES AVE 11220 S CHURCH ST | Owned by City - | RS-1 B3-2 B3-1 B3-1 B3-1 RS-3 PD 433 RS-2 | 18 ASHBURN 19 BEVERLY 19 MORGAN PARK | Unverified Unverified Partially Verified Partially Verified Partially Verified Partially Verified Partially Verified Partially Verified | |
| 25-06-501-003-0000 25-18-419-009-0000 25-19-202-013-0000 25-19-202-011-0000 25-19-202-008-0000 25-19-202-014-0000 25-17-316-002-0000 25-19-210-021-0000 25-18-318-017-0000 | 3746 W 84TH PL 9415 S CHARLES ST 11059 S HOMEWOOD AVE 11226 S VINCENNES AVE 11222 S VINCENNES AVE 11226 S VINCENNES AVE 11228 S VINCENNES AVE 10900 S VINCENNES AVE 11220 S CHURCH ST 2150 W 110TH PL | Owned by City | RS-1 B3-2 B3-1 B3-1 B3-1 RS-3 PD 433 RS-2 RS-1 | 18 ASHBURN 19 BEVERLY 19 MORGAN PARK | Unverified Unverified Partially Verified | |
| 25-06-501-003-0000 25-18-419-009-0000 25-19-202-013-0000 25-19-202-011-0000 25-19-202-008-0000 25-19-202-014-0000 25-17-316-002-0000 25-19-210-021-0000 25-18-318-017-0000 25-06-422-011-0000 | 3746 W 84TH PL 9415 S CHARLES ST 11059 S HOMEWOOD AVE 11226 S VINCENNES AVE 11222 S VINCENNES AVE 11216 S VINCENNES AVE 11228 S VINCENNES AVE 10900 S VINCENNES AVE 11220 S CHURCH ST 2150 W 110TH PL 9457 S WINCHESTER AVE | Owned by City | RS-1 B3-2 B3-1 B3-1 B3-1 RS-3 PD 433 RS-2 RS-1 B1-1 | 18 ASHBURN 19 BEVERLY 19 MORGAN PARK | Unverified Unverified Partially Verified Unverified Unverified | |
| 25-06-501-003-0000 25-18-419-009-0000 25-19-202-013-0000 25-19-202-011-0000 25-19-202-008-0000 25-19-202-014-0000 25-19-210-0010 25-19-316-002-0000 25-19-318-017-0000 25-19-318-017-0000 25-19-202-011-0000 | 3746 W 84TH PL 9415 S CHARLES ST 11059 S HOMEWOOD AVE 11226 S VINCENNES AVE 11222 S VINCENNES AVE 11228 S VINCENNES AVE 11228 S VINCENNES AVE 11290 S VINCENNES AVE 12900 S VINCENNES AVE 12120 S CHURCH ST 2150 W 110TH PL 9457 S WINCHESTER AVE 11220 S CINCENNES AVE | Owned by City | RS-1 B3-2 B3-1 B3-1 B3-1 RS-3 PD 433 RS-2 RS-1 B1-1 B3-1 | 18 ASHBURN 19 BEVERLY 19 MORGAN PARK 19 BEVERLY 19 BEVERLY 19 MORGAN PARK | Unverified Unverified Partially Verified | |
| 25-06-501-003-0000 25-18-419-009-0000 25-19-202-013-0000 25-19-202-011-0000 25-19-202-008-0000 25-19-202-014-0000 25-17-316-002-0000 25-19-210-021-0000 25-18-318-017-0000 25-06-422-011-0000 25-19-316-001-0000 25-17-316-001-0000 | 3746 W 84TH PL 9415 S CHARLES ST 11059 S HOMEWOOD AVE 11226 S VINCENNES AVE 11222 S VINCENNES AVE 11226 S VINCENNES AVE 11228 S VINCENNES AVE 11220 S CHURCH ST 2150 W 110TH PL 9457 S WINCHESTER AVE 11220 S VINCENNES AVE | Owned by City | RS-1 B3-2 B3-1 B3-1 B3-1 RS-3 PD 433 RS-2 RS-1 B1-1 B3-1 RS-2 | 18 ASHBURN 19 BEVERLY 19 MORGAN PARK 19 BORGAN PARK 19 BEVERLY 19 MORGAN PARK 19 MORGAN PARK 19 MORGAN PARK | Unverified Unverified Partially Verified Unverified Unverified Unverified Unverified Unverified | |
| 25-06-501-003-0000 25-18-419-009-0000 25-19-202-0113-0000 25-19-202-011-0000 25-19-202-008-0000 25-19-202-014-0000 25-17-316-002-0000 25-19-210-021-0000 25-18-318-810-17-0000 25-19-202-010-0000 25-17-316-001-0000 25-17-316-001-0000 25-17-316-001-0000 | 3746 W 84TH PL 9415 S CHARLES ST 11059 S HOMEWOOD AVE 11226 S VINCENNES AVE 11226 S VINCENNES AVE 11216 S VINCENNES AVE 11216 S VINCENNES AVE 11200 S VINCENNES AVE 11200 S CHURCH ST 2150 W 110TH PL 9457 S WINCHESTER AVE 11220 S VINCENNES AVE 11250 S VINCENNES AVE 11251 W 109TH ST 10553 S CHURCH ST | Owned by City | RS-1 B3-2 B3-1 B3-1 B3-1 RS-3 PD 433 RS-2 RS-1 B1-1 B3-1 RS-2 RS-2 | 18 ASHBURN 19 BEVERLY 19 MORGAN PARK 19 BEVERLY 19 MORGAN PARK 19 BEVERLY 19 MORGAN PARK 19 BEVERLY | Unverified Unverified Partially Verified Unverified Partially Verified Unverified Partially Verified Partially Verified | |
| 25-06-501-003-0000 25-18-419-009-0000 25-19-202-013-0000 25-19-202-011-0000 25-19-202-008-0000 25-19-202-014-0000 25-19-216-0020 25-19-210-0010 25-19-210-0010 25-19-210-0000 25-19-316-001-0000 25-19-316-001-0000 25-19-316-001-0000 25-19-316-001-0000 25-19-209-026-0000 | 3746 W 84TH PL 9415 S CHARLES ST 11059 S HOMEWOOD AVE 11226 S VINCENNES AVE 11222 S VINCENNES AVE 11228 S VINCENNES AVE 11228 S VINCENNES AVE 11290 S VINCENNES AVE 12900 S VINCENNES AVE 12900 S VINCENNES AVE 12900 S VINCENNES AVE 12150 W 110TH PL 9457 S WINCHESTER AVE 11520 S VINCENNES AVE 1551 W 109TH ST 10533 S CHURCH ST 11228 S HERMOSA AVE | Owned by City | RS-1 B3-2 B3-1 B3-1 RS-3 PD 433 RS-2 RS-1 B1-1 B3-1 RS-2 RS-2 RS-2 | 18 ASHBURN 19 BEVERLY 19 MORGAN PARK 19 BEVERLY 19 MORGAN PARK | Unverified Unverified Partially Verified Unverified Partially Verified Unverified Partially Verified Unverified Unverified | |
| 25-06-501-003-0000 25-18-419-009-0000 25-19-202-013-0000 25-19-202-011-0000 25-19-202-008-0000 25-19-202-014-0000 25-17-316-002-0000 25-19-210-021-0000 25-19-210-021-0000 25-19-318-017-0000 25-19-316-001-0000 25-17-316-001-0000 25-17-316-001-0000 25-17-316-001-0000 25-17-316-001-0000 25-119-209-026-0000 20-14-311-036-0000 | 3746 W 84TH PL 9415 S CHARLES ST 11059 S HOMEWOOD AVE 11226 S VINCENNES AVE 11222 S VINCENNES AVE 11226 S VINCENNES AVE 11228 S VINCENNES AVE 10900 S VINCENNES AVE 1220 S CHURCH ST 2150 W 110TH PL 9457 S WINCHESTER AVE 1220 S VINCENNES AVE 1551 W 109TH ST 10553 S CHURCH ST 11228 S HERMOSA AVE 11228 S HERMOSA AVE 1126 E 62ND ST | Owned by City | RS-1 B3-2 B3-1 B3-1 RS-3 PD 433 RS-2 RS-1 B1-1 B3-1 RS-2 RS-2 RS-2 | 18 ASHBURN 19 BEVERLY 19 MORGAN PARK 19 BEVERLY 19 MORGAN PARK 10 MORGAN PARK 10 MORGAN PARK 10 MORGAN PARK 10 MORGAN PARK 11 MORGAN PARK 12 MORGAN PARK 12 MORGAN PARK 13 MORGAN PARK 14 MORGAN PARK 15 MORGAN PARK 16 MORGAN PARK 17 MORGAN PARK 18 MORGAN PARK 18 MORGAN PARK 19 MORGAN PARK | Unverified Unverified Partially Verified Unverified Unverified Partially Verified Unverified Unverified Unverified Unverified Unverified Unverified | |
| 25-06-501-003-0000 25-18-419-009-0000 25-19-202-013-0000 25-19-202-011-0000 25-19-202-008-0000 25-19-202-014-0000 25-17-316-002-0000 25-19-210-021-0000 25-19-210-010-0000 25-19-202-010-0000 25-19-202-010-0000 25-17-316-001-0000 25-17-316-001-0000 25-17-316-001-0000 25-17-316-001-0000 25-17-316-001-0000 25-17-316-001-0000 25-17-316-001-0000 25-17-316-00000 20-14-417-021-0000 | 3746 W 84TH PL 9415 S CHARLES ST 11059 S HOMEWOOD AVE 11226 S VINCENNES AVE 11222 S VINCENNES AVE 11216 S VINCENNES AVE 11218 S VINCENNES AVE 10900 S VINCENNES AVE 11220 S CHURCH ST 2150 W 110TH PL 9457 S WINCHESTER AVE 11220 S VINCENNES AVE 11220 S CHURCH ST 11228 S HERMOSA AVE 1126 E 6200 S T 6136 S KIMBARK AVE | Owned by City | RS-1 B3-2 B3-1 B3-1 RS-3 PD 433 RS-2 RS-1 B1-1 B3-1 RS-2 RS-2 RS-2 RS-2 RS-2 | 18 ASHBURN 19 BEVERLY 19 MORGAN PARK 19 BEVERLY 19 MORGAN PARK 19 BEVERLY 19 MORGAN PARK 19 BEVERLY 20 MORGAN PARK 21 BEVERLY 22 MORGAN PARK 23 BEVERLY 24 MORGAN PARK 25 WOODLAWN 26 WOODLAWN | Unverified Unverified Partially Verified Unverified Unverified Partially Verified Unverified | |
| 25-06-501-003-0000 25-18-419-009-0000 25-19-202-013-0000 25-19-202-011-0000 25-19-202-008-0000 25-19-202-014-0000 25-19-316-002-0000 25-19-316-002-0000 25-19-210-021-0000 25-19-202-011-0000 25-19-202-010-0000 25-17-316-001-0000 25-17-316-001-0000 25-17-131-049-0000 25-19-209-026-0000 20-14-311-036-00000 20-14-311-036-00000 20-15-312-011-00000 | 3746 W 84TH PL 9415 S CHARLES ST 11059 S HOMEWOOD AVE 11226 S VINCENNES AVE 11222 S VINCENNES AVE 11226 S VINCENNES AVE 11228 S VINCENNES AVE 10900 S VINCENNES AVE 1220 S CHURCH ST 2150 W 110TH PL 9457 S WINCHESTER AVE 1220 S VINCENNES AVE 1551 W 109TH ST 10553 S CHURCH ST 11228 S HERMOSA AVE 11228 S HERMOSA AVE 1126 E 62ND ST | Owned by City | RS-1 B3-2 B3-1 B3-1 RS-3 PD 433 RS-2 RS-1 B1-1 B3-1 RS-2 RS-2 RS-2 RS-2 RM-5 RM-5 | 18 ASHBURN 19 BEVERLY 19 MORGAN PARK 19 BEVERLY 19 MORGAN PARK 19 BEVERLY 19 MORGAN PARK 19 BEVERLY 19 MORGAN PARK 20 WOODLAWN 20 WOODLAWN 20 WASHINGTON PARK | Unverified Unverified Partially Verified Unverified Partially Verified Unverified Unverified Unverified Unverified Unverified Unverified Unverified Unverified Unverified | |
| 25-06-501-003-0000 25-18-419-009-0000 25-19-202-013-0000 25-19-202-011-0000 25-19-202-008-0000 25-19-202-014-0000 25-17-316-002-0000 25-19-210-021-0000 25-19-210-010-0000 25-19-202-010-0000 25-19-202-010-0000 25-17-316-001-0000 25-17-316-001-0000 25-17-316-001-0000 25-17-316-001-0000 25-17-316-001-0000 25-17-316-001-0000 25-17-316-001-0000 25-17-316-00000 20-14-417-021-0000 | 3746 W 84TH PL 9415 S CHARLES ST 11059 S HOMEWOOD AVE 11226 S VINCENNES AVE 11222 S VINCENNES AVE 11216 S VINCENNES AVE 11218 S VINCENNES AVE 10900 S VINCENNES AVE 11220 S CHURCH ST 2150 W 110TH PL 9457 S WINCHESTER AVE 11220 S VINCENNES AVE 11220 S CHURCH ST 11228 S HERMOSA AVE 1126 E 6200 S T 6136 S KIMBARK AVE | Owned by City | RS-1 B3-2 B3-1 B3-1 RS-3 PD 433 RS-2 RS-1 B1-1 B3-1 RS-2 RS-2 RS-2 RS-2 RS-2 | 18 ASHBURN 19 BEVERLY 19 MORGAN PARK 19 BEVERLY 19 MORGAN PARK 19 BEVERLY 19 MORGAN PARK 19 BEVERLY 20 MORGAN PARK 21 BEVERLY 22 MORGAN PARK 23 BEVERLY 24 MORGAN PARK 25 WOODLAWN 26 WOODLAWN | Unverified Unverified Partially Verified Unverified Unverified Partially Verified Unverified | |
| 25-06-501-003-0000 25-18-419-009-0000 25-19-202-013-0000 25-19-202-011-0000 25-19-202-008-0000 25-19-202-014-0000 25-19-316-002-0000 25-19-316-002-0000 25-19-210-021-0000 25-19-202-011-0000 25-19-202-010-0000 25-17-316-001-0000 25-17-316-001-0000 25-17-131-049-0000 25-19-209-026-0000 20-14-311-036-00000 20-14-311-036-00000 20-15-312-011-00000 | 3746 W 84TH PL 9415 S CHARLES ST 11059 S HOMEWOOD AVE 11226 S VINCENNES AVE 11222 S VINCENNES AVE 11226 S VINCENNES AVE 11216 S VINCENNES AVE 11208 S VINCENNES AVE 10900 S VINCENNES AVE 10900 S VINCENNES AVE 1220 S CHURCH ST 2150 W 110TH PL 9457 S WINCHESTER AVE 11220 S VINCENNES AVE 1551 W 109TH ST 10553 S CHURCH ST 11228 S HERMOSA AVE 1126 E 62ND ST 1136 S KIMBARK AVE 6205 S STATE ST | Owned by City | RS-1 B3-2 B3-1 B3-1 RS-3 PD 433 RS-2 RS-1 B1-1 B3-1 RS-2 RS-2 RS-2 RS-2 RM-5 RM-5 | 18 ASHBURN 19 BEVERLY 19 MORGAN PARK 19 BEVERLY 19 MORGAN PARK 19 BEVERLY 19 MORGAN PARK 19 BEVERLY 19 MORGAN PARK 20 WOODLAWN 20 WOODLAWN 20 WASHINGTON PARK | Unverified Unverified Partially Verified Unverified Partially Verified Unverified Unverified Unverified Unverified Unverified Unverified Unverified Unverified Unverified | |
| 25-06-501-003-0000 25-18-419-009-0000 25-19-202-013-0000 25-19-202-011-0000 25-19-202-008-0000 25-19-202-014-0000 25-19-210-021-0000 25-19-210-021-0000 25-19-210-021-0000 25-19-210-0000 25-19-316-001-0000 25-17-316-001-0000 25-17-316-001-0000 25-17-313-049-0000 25-19-209-026-0000 20-14-311-036-0000 20-15-312-009-0000 | 3746 W 84TH PL 9415 S CHARLES ST 11059 S HOMEWOOD AVE 11226 S VINCENNES AVE 11222 S VINCENNES AVE 11228 S VINCENNES AVE 11228 S VINCENNES AVE 11290 S VINCENNES AVE 11290 S VINCENNES AVE 1220 S CHURCH ST 2150 W 110TH PL 9457 S WINCHESTER AVE 11220 S VINCENNES AVE 1551 W 109TH ST 10553 S CHURCH ST 11228 S HERMOSA AVE 1126 E 62ND ST 6136 S KIMBARK AVE 620S S STATE ST 6152 S STATE ST | Owned by City | RS-1 B3-2 B3-1 B3-1 B3-1 RS-3 RS-2 RS-1 B1-1 RS-2 RS-2 RS-2 RM-5 RM-5 RM-5 RM-5 RM-5 RM-5 RM-5 RM-5 | 18 ASHBURN 19 BEVERLY 19 MORGAN PARK 19 BEVERLY 19 MORGAN PARK 19 BEVERLY 19 MORGAN PARK 20 WOODLAWN 20 WASHINGTON PARK 20 GREATER GRAND CROSSING | Unverified Unverified Partially Verified Unverified Partially Verified Unverified | 1/18/2005 - |
| 25-06-501-003-0000 25-18-419-009-0000 25-19-202-0113-0000 25-19-202-011-0000 25-19-202-008-0000 25-19-202-014-0000 25-19-202-014-0000 25-17-316-002-0000 25-19-210-021-0000 25-19-202-010-0000 25-19-202-010-0000 25-17-316-001-0000 25-17-316-001-0000 25-17-316-010-0000 25-17-313-049-0000 25-19-209-026-00000 20-14-312-011-0000 20-15-312-011-0000 20-15-312-011-0000 20-15-312-011-0000 | 3746 W 84TH PL 9415 S CHARLES ST 11059 S HOMEWOOD AVE 11226 S VINCENNES AVE 11222 S VINCENNES AVE 11216 S VINCENNES AVE 11218 S VINCENNES AVE 10900 S VINCENNES AVE 10900 S VINCENNES AVE 11220 S CHURCH ST 2150 W 110TH PL 9457 S WINCHESTER AVE 11220 S VINCENNES AVE 11220 S VINCENNES AVE 11220 S VINCENNES AVE 11220 S VINCENS AVE 11220 S VINCENNES AVE 11220 S VINCENNES AVE 11218 S HERMOSA AVE 11226 E GEND ST 6136 S KIMBARK AVE 6205 S STATE ST 61512 S STATE ST 805 W 63RD ST | Owned by City | RS-1 B3-2 B3-1 B3-1 B3-1 RS-3 PD 433 RS-2 RS-1 B1-1 B3-1 RS-2 RS-2 RS-2 RM-5 M1-2 M1-2 | 18 ASHBURN 19 BEVERLY 19 MORGAN PARK 10 WOODLAWN 10 WOODLAWN 10 WOODLAWN 10 WASHINGTON PARK 10 GREATER GRAND CROSSING 10 EVELEWOOD | Unverified Unverified Partially Verified Unverified Verified Verified | 1/18/2005 - |
| 25-06-501-003-0000 25-18-419-009-0000 25-19-202-013-0000 25-19-202-011-0000 25-19-202-008-0000 25-19-202-014-0000 25-19-210-021-0000 25-19-210-021-0000 25-18-318-017-0000 25-08-318-017-0000 25-19-202-010-0000 25-17-316-001-0000 25-17-316-001-0000 25-17-316-001-0000 25-17-316-001-0000 20-13-312-001-0000 20-13-312-001-0000 20-15-312-001-0000 20-15-312-001-0000 20-15-312-001-0000 20-15-312-001-0000 20-16-302-0017-0000 | 3746 W 84TH PL 9415 S CHARLES ST 11059 S HOMEWOOD AVE 11226 S VINCENNES AVE 11222 S VINCENNES AVE 11226 S VINCENNES AVE 11216 S VINCENNES AVE 11228 S VINCENNES AVE 11220 S CHURCH ST 2150 W 110TH PL 9457 S WINCHESTER AVE 11220 S CHURCH ST 11220 S CHURCH ST 11220 S CHURCH ST 11220 S CHURCH ST 10553 S CHURCH ST 11286 S ERBMOSA AVE 1126 E 62ND ST 6136 S KIMBARK AVE 6205 S STATE ST 6152 S STATE ST 6152 S STATE ST 6153 S GROST 5944 S WALLACE ST | Owned by City | RS-1 B3-2 B3-1 B3-1 B3-1 RS-3 PD 433 RS-2 RS-1 B3-1 B3-1 RS-2 RS-2 RS-2 RM-5 M1-2 M1-2 M1-2 | 18 ASHBURN 19 BEVERLY 19 MORGAN PARK 19 BEVERLY 19 MORGAN PARK 19 BEVERLY 19 MORGAN PARK 20 WOODLAWN 20 WOODLAWN 20 WOODLAWN 20 WASHINGTON PARK 20 GREATER GRAND CROSSING 20 ENGLEWOOD 20 ENGLEWOOD | Unverified Unverified Partially Verified Unverified | 1/18/2005 |
| 25-06-501-003-0000 25-18-419-005-0000 25-19-202-013-0000 25-19-202-011-0000 25-19-202-014-0000 25-19-202-014-0000 25-19-202-014-0000 25-19-210-021-0000 25-19-210-021-0000 25-19-210-021-0000 25-19-316-001-0000 25-17-316-001-0000 25-17-316-001-0000 25-17-316-001-0000 25-17-316-001-0000 25-17-316-001-0000 25-17-316-001-0000 25-17-316-001-0000 20-14-311-036-0000 20-14-312-001-0000 20-15-312-001-0000 20-15-312-001-0000 20-16-302-017-0000 20-16-302-017-0000 | 3746 W 84TH PL 9415 S CHARLES ST 11059 S HOMEWOOD AVE 11226 S VINCENNES AVE 11222 S VINCENNES AVE 11222 S VINCENNES AVE 11228 S VINCENNES AVE 11290 S VINCENNES AVE 10900 S VINCENNES AVE 1220 S CHURCH ST 2150 W 110TH PL 9457 S WINCHESTER AVE 11220 S VINCENNES AVE 1551 W 109TH ST 10553 S CHURCH ST 11228 S HERMOSA AVE 1126 E 62ND ST 6136 S KIMBARK AVE 620S S STATE ST 6152 S STATE ST 805 W G3RD ST 9944 S WALLACE ST 515 W 65TH ST | Owned by City | RS-1 B3-2 B3-1 B3-1 B3-1 RS-3 PD 433 RS-2 RS-1 B1-1 B3-1 RS-2 RS-2 RS-2 RS-5 RM-5 RM-5 M1-2 C1-2 M1-2 C1-2 | 18 ASHBURN 19 BEVERLY 19 MORGAN PARK 19 BEVERLY 19 MORGAN PARK 19 BEVERLY 19 MORGAN PARK 20 WOODLAWN 20 WOODLAWN 20 WOODLAWN 20 WOODLAWN 20 GREATER GRAND CROSSING 20 ENGLEWOOD 20 ENGLEWOOD | Unverified Unverified Partially Verified Unverified Partially Verified Unverified | 1/18/2005 - 5/22/1995 - |
| 25-06-501-003-0000 25-18-419-009-0000 25-19-202-013-0000 25-19-202-013-0000 25-19-202-014-0000 25-19-202-014-0000 25-19-202-014-0000 25-19-210-021-0000 25-19-210-021-0000 25-19-210-010-0000 25-19-202-010-0000 25-19-202-010-0000 25-17-316-001-0000 25-17-316-001-0000 25-17-316-010-0000 25-13-2101-0000 20-15-312-011-0000 20-15-312-011-0000 20-15-312-010-0000 20-16-302-017-0000 20-16-302-017-00000 20-21-110-000-0000 20-21-110-0000000000 | 3746 W 84TH PL 9415 S CHARLES ST 11059 S HOMEWOOD AVE 11226 S VINCENNES AVE 11222 S VINCENNES AVE 11228 S VINCENNES AVE 11228 S VINCENNES AVE 11228 S VINCENNES AVE 11220 S CHURCH ST 2150 W 110TH PL 9457 S WINCHESTER AVE 11220 S VINCENNES AVE 11220 S VINCENNES AVE 11220 S VINCENNES AVE 11220 S VINCENNES AVE 1151 W 109TH ST 11228 S HERMOSA AVE 1126 E 62ND ST 11228 S HERMOSA AVE 1126 E 52ND ST 1125 S STATE ST 1125 S STATE ST 1125 S STATE ST 1125 S STATE ST 1125 W 65TH ST 1125 W 65TH ST | Owned by City | RS-1 B3-2 B3-1 B3-1 B3-1 RS-3 PD 433 RS-2 RS-1 B1-1 B3-1 RS-2 RS-2 RS-2 RM-5 M1-2 M1-2 M1-2 M1-2 RT-4 | 18 ASHBURN 19 BEVERLY 19 MORGAN PARK 20 WOODLAWN 20 WOODLAWN 20 WASHINGTON PARK 20 GREATER GRAND CROSSING 20 ENGLEWOOD 20 ENGLEWOOD 20 ENGLEWOOD 20 ENGLEWOOD | Unverified Unverified Partially Verified Unverified | - - - |
| 25-06-501-003-0000 25-18-419-009-0000 25-19-202-011-0000 25-19-202-011-0000 25-19-202-008-0000 25-19-202-008-0000 25-19-202-008-0000 25-19-210-0021-0000 25-18-318-017-0000 25-08-318-017-0000 25-19-202-010-0000 25-17-316-001-0000 25-17-316-001-0000 25-17-316-001-0000 25-17-316-001-0000 20-14-311-036-0000 20-14-311-036-0000 20-15-312-009-0000 20-15-312-009-0000 20-15-312-009-0000 20-15-312-009-0000 20-15-312-009-0000 20-11-19-006-00000 20-21-1119-006-00000 20-21-111-005-00000 20-21-111-015-00000 | 3746 W 84TH PL 9415 S CHARLES ST 11059 S HOMEWOOD AVE 11226 S VINCENNES AVE 11222 S VINCENNES AVE 11216 S VINCENNES AVE 11216 S VINCENNES AVE 11216 S VINCENNES AVE 11220 S CHURCH ST 2150 W 1107H PL 9457 S WINCHESTER AVE 11220 S CHURCH ST 11220 S CHURCH ST 11220 S CHURCH ST 10553 S CHURCH ST 11226 E 62ND ST 6136 S KIMBARK AVE 6205 S STATE ST 6152 S STATE ST 6154 S GARD ST 515 W 657H ST 515 W 657H ST 435 W 657H ST 435 W 657H ST | Owned by City | RS-1 B3-2 B3-1 B3-1 B3-1 RS-3 PD 433 RS-2 RS-1 B1-1 RS-2 RS-2 RS-2 RM-5 RM-5 RM-5 M1-2 C1-2 M1-2 RT-4 RT-4 | 18 ASHBURN 19 BEVERLY 19 MORGAN PARK 19 BEVERLY 19 MORGAN PARK 19 BEVERLY 19 MORGAN PARK 20 WOODLAWN 20 ENGLEWOOD | Unverified Unverified Partially Verified Unverified | |

| 20.00.420.046.0000 | 1302 W 51ST ST | Ownerd by City | D2 2 | 20 NEW CITY | Manifel at | 2/42/4000 |
|------------------------------------------|------------------------------------------|------------------------------------|--------------|------------------------------|----------------------------------------------|----------------------------|
| 20-08-129-046-0000 20-16-113-023-0000 | 1302 W 5151 ST 5710 S UNION AVE | Owned by City - Owned by City - | B3-2 RS-3 | 20 NEW CITY 20 ENGLEWOOD | Verified Verified | 3/12/1998 - 3/20/2006 - |
| 20-09-309-018-0000 | 5243 S EMERALD AVE | Owned by City - | RS-3 | 20 NEW CITY | Verified | 6/16/2004 - |
| 20-16-220-017-0000 | 5809 S PERRY AVE | Owned by City - | RS-3 | 20 WASHINGTON PARK | Partially Verified | 12/10/1919 - |
| 20-23-113-036-0000 | 6554 S DREXEL AVE | Owned by City - | RT-4 | 20 WOODLAWN | Partially Verified - | ,, |
| 20-23-113-035-0000 | 6552 S DREXEL AVE | Owned by City - | RT-4 | 20 WOODLAWN | Partially Verified - | - |
| 20-23-106-037-0000 | 6341 S ELLIS AVE | Owned by City - | RT-4 | 20 WOODLAWN | Partially Verified - | - |
| 20-23-104-074-0000 | 6450 S INGLESIDE AVE | Owned by City - | RT-4 | 20 WOODLAWN | Partially Verified - | - |
| 20-23-110-035-0000 | 6454 S MINERVA AVE | Owned by City - | RT-4 | 20 WOODLAWN | Partially Verified - | - |
| 20-23-100-018-0000 | 6354 S MARYLAND AVE | Owned by City - | RM-5 | 20 WOODLAWN | Partially Verified - | - |
| 20-23-106-013-0000 20-16-311-011-0000 | 6343 S ELLIS AVE 501 W 60TH ST | Owned by City - Owned by City - | RT-4 RS-3 | 20 WOODLAWN 20 ENGLEWOOD | Partially Verified - Partially Verified - | - |
| 20-23-104-007-0000 | 6331 S DREXEL AVE | Owned by City - | RT-4 | 20 WOODLAWN | Partially Verified - | _ |
| 20-23-204-001-0000 | 1204 E 63RD ST | Owned by City - | PD 723 | 20 WOODLAWN | Verified | 7/15/1979 - |
| 20-20-223-034-0000 | 6558 S HALSTED ST | Owned by City - | B3-2 | 20 ENGLEWOOD | Partially Verified - | - |
| 20-21-117-023-0000 | 6537 S UNION AVE | Owned by City - | RT-4 | 20 ENGLEWOOD | Partially Verified - | = |
| 20-21-119-016-0000 | 504 W 65TH PL | Owned by City - | RT-4 | 20 ENGLEWOOD | Partially Verified - | - |
| 20-20-223-021-0000 | 6506 S HALSTED ST | Owned by City - | B3-2 | 20 ENGLEWOOD | Partially Verified - | - |
| 20-20-223-020-0000 | 6502 S HALSTED ST | Owned by City - | B3-2 | 20 ENGLEWOOD | Partially Verified - | - |
| 20-21-114-028-0000 | 6432 S STEWART AVE | Owned by City - | RT-4 | 20 ENGLEWOOD | Partially Verified - | - |
| 20-21-114-037-0000 | 6443 S EGGLESTON AVE | Owned by City - | RT-4 | 20 ENGLEWOOD | Partially Verified - | - |
| 20-16-320-029-0000 20-16-313-022-0000 | 6140 S STEWART AVE 544 W 61ST ST | Owned by City - | RS-3 RS-3 | 20 ENGLEWOOD 20 ENGLEWOOD | Partially Verified - | - |
| 20-14-408-010-0000 | 6149 S KIMBARK AVE | Owned by City - Owned by City - | RS-3 RM-5 | 20 WOODLAWN | Partially Verified - Partially Verified - | - |
| 20-22-206-001-0000 | 703 E 63RD ST | Owned by City - | B3-3 | 20 WOODLAWN | Verified | 9/10/1998 - |
| 20-23-220-006-0000 | 1419 E 65TH PL | Owned by City - | RM-5 | 20 WOODLAWN | Verified | 10/22/1996 - |
| 20-14-317-015-0000 | 1116 E 63RD ST | Owned by City - | PD 723 | 20 WOODLAWN | Verified | 12/23/1998 - |
| 20-16-323-023-0000 | 438 W ENGLEWOOD AVE | Owned by City - | RS-3 | 20 ENGLEWOOD | Verified | 11/9/1998 - |
| 20-23-210-012-0000 | 6442 S KIMBARK AVE | Owned by City - | RS-2 | 20 WOODLAWN | Unverified - | - |
| 20-23-100-016-0000 | 6350 S MARYLAND AVE | Owned by City - | RM-5 | 20 WOODLAWN | Unverified - | = |
| 20-23-101-017-0000 | 852 E 64TH ST | Owned by City - | RM-5 | 20 WOODLAWN | Unverified - | - |
| 20-23-105-009-0000 | 6344 S INGLESIDE AVE | Owned by City - | RT-4 | 20 WOODLAWN | Unverified - | - |
| 20-14-316-026-0000 | 1000 E 63RD ST | Owned by City - | PD 723 | 20 WOODLAWN | Unverified - | - |
| 20-14-318-016-0000 | 1160 E 63RD ST | Owned by City - | PD 723 | 20 WOODLAWN | Unverified - | - |
| 20-08-305-006-0000 | 1309 W 51ST ST | Owned by City - | B3-2 | 20 NEW CITY | Verified | 6/8/2004 - |
| 20-22-204-003-0000 | 611 E 63RD ST | Owned by City - | B3-3 | 20 WOODLAWN | Unverified - | - |
| 20-15-116-017-0000 | 5722 S PRAIRIE AVE | Owned by City - | RM-5 | 20 WASHINGTON PARK | Unverified - | - |
| 20-16-212-011-0000 20-16-100-073-0000 | 5702 S LA SALLE ST 5659 S HALSTED ST | Owned by City - Owned by City - | RS-3 C1-2 | 20 ENGLEWOOD 20 ENGLEWOOD | Unverified - Unverified - | = |
| 20-16-100-075-0000 | 5545 S HALSTED ST | Owned by City - Owned by City - | B3-2 | 20 ENGLEWOOD 20 ENGLEWOOD | Unverified - | - |
| 20-16-101-025-0000 | 5621 S EMERALD AVE | Owned by City - | RS-3 | 20 ENGLEWOOD 20 ENGLEWOOD | Unverified - | |
| 20-16-101-045-0000 | 5526 S UNION AVE | Owned by City - | RS-3 | 20 ENGLEWOOD | Unverified - | |
| 20-16-102-029-0000 | 5541 S UNION AVE | Owned by City - | RS-3 | 20 ENGLEWOOD | Unverified - | = |
| 20-16-415-009-0000 | 6123 S STEWART AVE | Owned by City - | RS-3 | 20 ENGLEWOOD | Unverified - | - |
| 20-16-415-011-0000 | 6125 S STEWART AVE | Owned by City - | RS-3 | 20 ENGLEWOOD | Unverified - | - |
| 20-16-415-042-0000 | 338 W 61ST PL | Owned by City - | RS-3 | 20 ENGLEWOOD | Unverified - | = |
| 20-16-422-015-0000 | 218 W 63RD ST | Owned by City - | M1-2 | 20 ENGLEWOOD | Unverified - | - |
| 20-15-122-023-0000 | 5806 S PRAIRIE AVE | Owned by City - | B3-3 | 20 WASHINGTON PARK | Unverified - | - |
| 20-15-313-057-0000 | 6671 S MICHIGAN AVE | Owned by City - | RT-4 | 20 GREATER GRAND CROSSING | Unverified - | - |
| 20-15-316-006-0000 | 6129 S PRAIRIE AVE | Owned by City - | RM-5 | 20 WASHINGTON PARK | Unverified - | - |
| 20-15-123-009-0000 | 5855 S PRAIRIE AVE | Owned by City - | RM-5 | 20 WASHINGTON PARK | Unverified - | - |
| 20-16-402-009-0000 | 327 W 59TH PL | Owned by City - | RS-3 | 20 ENGLEWOOD | Unverified - | - |
| 20-15-404-022-0000 | 6026 S ST LAWRENCE AVE | Owned by City - Owned by City - | RM-5 C1-2 | 20 WOODLAWN | Unverified - | - |
| 20-16-112-008-0000 20-16-112-011-0000 | 5727 S HALSTED ST 5737 S HALSTED ST | Owned by City - Owned by City - | C1-2 C1-2 | 20 ENGLEWOOD 20 ENGLEWOOD | Unverified - Unverified - | - |
| 20-16-112-011-0000 | 315 W 60TH PL | Owned by City - | RS-3 | 20 ENGLEWOOD 20 ENGLEWOOD | Unverified - | - |
| 20-16-409-020-0000 | 338 W 61ST ST | Owned by City - | RS-3 | 20 ENGLEWOOD | Unverified - | _ |
| 20-08-124-022-0000 | 5051 S ASHLAND AVE | Owned by City - | B3-2 | 20 NEW CITY | Unverified - | = |
| 20-15-317-001-0000 | 6109 S CALUMET AVE | Owned by City - | RT-3.5 | 20 WASHINGTON PARK | Unverified - | - |
| 20-15-111-006-0000 | 5625 S PRAIRIE AVE | Owned by City - | RM-5 | 20 WASHINGTON PARK | Unverified - | - |
| 20-15-111-007-0000 | 5643 S PRAIRIE AVE | Owned by City - | RM-5 | 20 WASHINGTON PARK | Unverified - | - |
| 20-08-107-028-0000 | 4743 S ELIZABETH ST | Owned by City - | RS-3 | 20 NEW CITY | Unverified - | - |
| 20-08-307-014-0000 | 5129 S ELIZABETH ST | Owned by City - | RT-4 | 20 NEW CITY | Unverified - | - |
| 20-08-411-003-0000 | 5205 S CARPENTER ST | Owned by City - | RS-3 | 20 NEW CITY | Unverified - | = |
| 20-08-416-001-0000 | 5301 S MAY ST | Owned by City - | RS-3 | 20 NEW CITY | Unverified - | - |
| 20-15-100-006-0000 | 5527 S STATE ST | Owned by City - | B1-2 | 20 WASHINGTON PARK | Unverified - | - |
| 20-08-310-006-0000 | 5217 S LAFLIN ST | Owned by City - | RS-3 | 20 NEW CITY | Unverified - | - |
| 20-08-115-046-0000 20-08-214-033-0000 | 4852 S RACINE AVE 5026 S MAY ST | Owned by City - Owned by City - | RS-3 RS-3 | 20 NEW CITY 20 NEW CITY | Unverified - Unverified - | - |
| 20-09-309-020-0000 | 5249 S EMERALD AVE | Owned by City - | RS-3 | 20 NEW CITY | Unverified - | _ |
| 20-08-422-036-0000 | 5334 S HALSTED ST | Owned by City - | C1-2 | 20 NEW CITY | Unverified - | - |
| 20-08-426-023-0000 | 5420 S MORGAN ST | Owned by City - | RS-3 | 20 NEW CITY | Unverified - | - |
| 20-15-108-001-0000 | 5601 S WABASH AVE | Owned by City - | RT-4 | 20 WASHINGTON PARK | Unverified - | - |
| 20-15-108-030-0000 | 5624 S MICHIGAN AVE | Owned by City - | RM-5 | 20 WASHINGTON PARK | Unverified - | - |
| 20-08-401-002-0000 | 5103 S MAY ST | Owned by City - | B3-2 | 20 NEW CITY | Unverified - | - |
| 20-08-216-038-0000 | 1054 W 51ST ST | Owned by City - | B3-2 | 20 NEW CITY | Unverified - | - |
| 20-08-216-046-0000 | 1032 W 51ST ST | Owned by City - | B3-2 | 20 NEW CITY | Unverified - | - |
| 20-08-220-002-0000 | 5039 S MORGAN ST | Owned by City - | RS-3 | 20 NEW CITY | Unverified - | - |
| 20-08-401-049-0000 20-08-402-024-0000 | 5159 S MAY ST 5100 S CARPENTER ST | Owned by City - Owned by City - | RS-3 B3-2 | 20 NEW CITY 20 NEW CITY | Unverified - Unverified - | = |
| 20-08-402-040-0000 | 5146 S CARPENTER ST | Owned by City - | RS-3 | 20 NEW CITY | Unverified - | - |
| 20-15-303-027-0000 | 5922 S PRAIRIE AVE | Owned by City - | RM-5 | 20 WASHINGTON PARK | Unverified - | _ |
| 20-08-407-030-0000 | 824 W 52ND ST | Owned by City - | RS-3 | 20 NEW CITY | Unverified - | _ |
| 20-08-407-031-0000 | 820 W 52ND ST | Owned by City - | RS-3 | 20 NEW CITY | Unverified - | - |
| 20-08-129-028-0000 | 5024 S THROOP ST | Owned by City - | RS-3 | 20 NEW CITY | Unverified - | - |
| 20-08-129-035-0000 | 5040 S THROOP ST | Owned by City - | RS-3 | 20 NEW CITY | Unverified - | = |
| 20-08-130-028-0000 | 5024 S ELIZABETH ST | Owned by City - | RS-3 | 20 NEW CITY | Unverified - | - |
| 20-08-130-033-0000 | 5038 S ELIZABETH ST | Owned by City - | RS-3 | 20 NEW CITY | Unverified - | - |
| 20-15-109-049-0000 | 5638 S INDIANA AVE | Owned by City - | RM-5 | 20 WASHINGTON PARK | Unverified - | - |
| 20-23-110-036-0000 | 6452 S MINERVA AVE | Owned by City - | RT-4 | 20 WOODLAWN | Unverified - | - |
| 20-21-204-031-0000 | 6210 S STEWART AVE | Owned by City - | RS-3 | 20 ENGLEWOOD | Unverified - | - |
| 20-22-228-026-0000 | 6612 S CHAMPLAIN AVE | Owned by City - Owned by City - | RT-4 | 20 WOODLAWN | Unverified - | - |
| 20-22-200-032-0000 20-22-202-001-0000 | 6350 S VERNON AVE 6305 S EBERHART AVE | Owned by City - Owned by City - | RT-4 B3-3 | 20 WOODLAWN 20 WOODLAWN | Unverified - Unverified - | - |
| 20-21-210-024-0000 | 6542 S ROSS AVE | Owned by City - | RT-4 | 20 ENGLEWOOD | Unverified - | - |
| 20-16-414-044-0000 | 6016 S STATE ST | Owned by City - | C1-2 | 20 WASHINGTON PARK | Verified | 4/15/2005 - |
| 20-15-312-031-0000 | 6140 S STATE ST | Owned by City - | M1-2 | 20 GREATER GRAND CROSSING | Unverified - | -//13/2003 |
| 20-22-205-006-0000 | 655 E 63RD ST | Owned by City - | B3-3 | 20 WOODLAWN | Unverified - | - |
| 20-16-300-082-0000 | 5940 S UNION AVE | Owned by City - | RS-3 | 20 ENGLEWOOD | Unverified - | - |
| 20-21-112-035-0000 | 6450 S NORMAL BLVD | Owned by City - | RT-4 | 20 ENGLEWOOD | Unverified - | - |
| 20-08-411-013-0000 | 5225 S CARPENTER ST | Owned by City - | RS-3 | 20 NEW CITY | Unverified - | - |
| | | | | | | |

| | 6151 S STATE ST | Owned by City | - | M1-2 | 20 WASHINGTON PARK | Unverified | = | - |
|--------------------------------------------------------------------------------------------------------------------------------------------------------------------------------------------------------------------------------------------------------------------------------------------------------------------------------------------------------------------------------------------------------------------------------------------------------------------------------------------------------------------------------------------------------------------------------------------------------------------------------------------------------------------------------------------------------------------------------------------------------------------------------------------------------------------------------------------------------------------------------------------------------------------------------------------------------------------------------------------------------------------------------------------------------------------------------------------------------------------------------------------------------------------------------------------------------------------------------------------------------------------------------------------------------------------------------------------------------------------------------------------------------------------------------------------------------------------------------------------------------------------------------------------------------------------------------------------------------------------------------------------------------------------------------------------------------------------------------------------------------------------------------------------------------------------------------------------------------------------------------------------------------------------------------------------------------------------------------------------------------------------------------------------------------------------------------------------------------------------------------|--------------------------------------------------------------------------------------------------------------------------------------------------------------------------------------------------------------------------------------------------------------------------------------------------------------------------------------------------------------------------------------------------------------------------------------------------------------------------------------------------------------------------------------------------------------------------------------------------------------------------------------------------------------------------------------------------------------------------------------------------------------------------------------------------------------------------------------------------------------------------------------------------------------------------------------------------------------------------------------------------------------------------------------------------------------------------------------------------------------------------------------------------------------------------------------------------------------------------------------------------------------------------------------------------------------------------------------------------------------------------------------------------------------------------------------------------------------------------------------------------------------------------------------------------------------------------------------------------------------------------------------------------------------------------------------------------------------------------------------------------------------------------------------------------------------------------------------------------------------------------------------------------------------------------------------------------------------------------------------------------------------------------------------------------------------------------------------------------------------------------------|--------------------------------------------------------------------------------------------------------------------------------------------------------------------------------------------------------------------------------------------------------------------------------------------------------------------------------------------------------------------------------------------------------------------------------------------------------------------------------------------------------------------------------------------------------------------------------------------------------------------------------------------------------------------------------------------------------------------------------------------------------------------------------------------------------------------------------------------------------------------------------------------------------------------------------------------------------------------------------------------------------------------------------------------------------------------------------------------------------------------------------------------------------------------------------------------------------------------------------------------------------------------------------------------------------------------------------------------------------------------------------------------------------------------------------------------------------------------------------------------------------------------------------------------------------------------------------------------------------------------------------------------------------------------------------------------------------------------------------------------------------------------------------------------------------------------------------------------------------------------------------------------------------------------------------------------------------------------------------------------------------------------------------------------------------------------------------------------------------------------------------|------------------|--------------------------------------------------------------------------------------------------------------------------------------------------------------------------------------------------------------------------------------------------------------------------------------------------------------------------------------------------------------------------------------------------------------------------------------------------------------------------------------------------------------------------------------------------------------------------------------------------------------------------------------------------------------------------------------------------------------------------------------------------------------------------------------------------------------------------------------------------------------------------------------------------------------------------------------------------------------------------------------------------------------------------------------------------------------------------------------------------------------------------------------------------------------------------------------------------------------------------------------------------------------------------------------------------------------------------------------------------------------------------------------------------------------------------------------------------------------------------------------------------------------------------------------------------------------------------------------------------------------------------------------------------------------------------------------------------------------------------------------------------------------------------------------------------------------------------------------------------------------------------------------------------------------------------------------------------------------------------------------------------------------------------------------------------------------------------------------------------------------------------------------------------------------------------------------------------------------------------------------------------------------------------------------------------------------------------------------------------------------------------------------------------------------------------------------------------------------------------------------------------------------------------------------------------------------------------------------------------------------------------------------------------------------------------------------------------------------------------------------------------------------------------------------------------------------------------------------|--------------------------------------------------------------------------------------------------------------------------------------------------------------------------------------------------------------------------------------------------------------------------------------------------------------------------------------------------------------------------------------------------------------------------------------------------------------------------------------------------------------------------------------------------------------------------------------------------------------------------------------------------------------------------------------------------------------------------------------------------------------------------------------------------------------------------------------------------------------------------------------------------------------------------------------------------------------------------------------------------------------------------------------------------------------------------------------------------------------------------------------------------------------------------------------------------------------------------------------------------------------------------------------------------------------------------------------------------------------------------------------------------------------------------------------------------------------------------------------------------------------------------------------------------------------------------------------------------------------------------------------------------------------------------------------------------------------------------------------------------------------------------------------------------------------------------------------------------------------------------------------------------------------------------------------------------------------------------------------------------------------------------------------------------------------------------------------------------------------------------------|-----------------------------------------------------------------------------------------------------------------------------------------------------------------------------------------------------------------------------------------------------------------------------------------------------------------------------------------------------------------------------------------------------------------------------------------------------------------------------------------------------------------------------------------------------------------------------------------------------------------------------------------------------------------------------------------------------------------------------------------------------------------------------------------------------------------------------------------------|--------------------------------|---|
| | 6150 S STATE ST | Owned by City | - | M1-2 | 20 GREATER GRAND CROSSING | Unverified | - | - |
| 20-15-312-042-0000 | 6130 S STATE ST | Owned by City | - | M1-2 | 20 GREATER GRAND CROSSING | Unverified | - | - |
| 20-16-302-005-0000 | 5921 S LOWE AVE | Owned by City | - | M1-2 | 20 ENGLEWOOD | Unverified | - | - |
| 20-16-309-017-0000 | 611 W 60TH ST | Owned by City | - | RS-3 | 20 ENGLEWOOD | Unverified | = | - |
| 20-16-302-031-0000 | 600 W 60TH ST | Owned by City | - | RS-3 | 20 ENGLEWOOD | Unverified | - | _ |
| | 6528 S HALSTED ST | Owned by City | _ | B3-2 | 20 ENGLEWOOD | Unverified | _ | _ |
| | 6524 S NORMAL BLVD | Owned by City | _ | RT-4 | 20 ENGLEWOOD | Unverified | _ | _ |
| | 6434 S PARNELL AVE | | | | | | | |
| | | Owned by City | - | RT-4 | 20 ENGLEWOOD | Unverified | - | - |
| | 6415 S PARNELL AVE | Owned by City | - | RT-4 | 20 ENGLEWOOD | Unverified | - | - |
| 20-21-105-038-0000 | 6358 S NORMAL BLVD | Owned by City | - | RT-4 | 20 ENGLEWOOD | Unverified | - | - |
| 20-16-317-032-0000 | 6114 S STEWART AVE | Owned by City | - | RS-3 | 20 ENGLEWOOD | Unverified | - | - |
| 20-16-314-027-0000 | 424 W 61ST ST | Owned by City | - | RS-3 | 20 ENGLEWOOD | Unverified | - | - |
| 20-07-223-027-0000 | 4922 S ASHLAND AVE | Owned by City | - | B3-2 | 20 NEW CITY | Unverified | = | - |
| 20-22-215-001-0000 | 6407 S EVANS AVE | Owned by City | Υ | RT-4 | 20 WOODLAWN | Partially Verified | - | _ |
| | 5839 S SHIELDS AVE | Owned by City | _ | RS-3 | 20 ENGLEWOOD | Unverified | = | _ |
| | 5815 S INDIANA AVE | Owned by City | _ | RM-5 | 20 WASHINGTON PARK | Verified | 9/19/1980 | _ |
| | 700 W GARFIELD BLVD | | _ | | | | | |
| | | Owned by City | - | RS-3 | 20 NEW CITY | Verified | 1/9/2002 | |
| | 5700 S EMERALD AVE | Owned by City | - | RS-3 | 20 ENGLEWOOD | Verified | 8/18/1999 | |
| 20-08-129-019-0000 | 5000 S THROOP ST | Owned by City | - | RS-3 | 20 NEW CITY | Verified | 12/15/1999 | - |
| 20-08-430-013-0000 | 5436 S HALSTED ST | Owned by City | - | B3-2 | 20 NEW CITY | Verified | 12/16/1998 | - |
| 20-08-127-037-0000 | 1424 W 51ST ST | Owned by City | - | B3-2 | 20 NEW CITY | Verified | 3/9/2005 | - |
| 20-23-115-029-0000 | 6528 S ELLIS AVE | Owned by City | - | RT-4 | 20 WOODLAWN | Partially Verified | - | _ |
| | 6526 S ELLIS AVE | Owned by City | _ | RT-4 | 20 WOODLAWN | Partially Verified | _ | _ |
| | 6524 S ELLIS AVE | | | RT-4 | 20 WOODLAWN | Partially Verified | | |
| | | Owned by City | - | | | | - | - |
| | 1415 E 65TH PL | Owned by City | - | RM-5 | 20 WOODLAWN | Partially Verified | - | - |
| | 1436 E 65TH PL | Owned by City | - | RM-5 | 20 WOODLAWN | Partially Verified | - | - |
| 20-23-115-001-0000 | 6503 S INGLESIDE AVE | Owned by City | - | RT-4 | 20 WOODLAWN | Partially Verified | - | - |
| 20-16-314-004-0000 | 447 W 60TH PL | Owned by City | - | RS-3 | 20 ENGLEWOOD | Partially Verified | = | - |
| | 6236 S UNIVERSITY AVE | Owned by City | - | PD 723 | 20 WOODLAWN | Partially Verified | - | _ |
| | 4842 S MAY ST | Owned by City | _ | M2-2 | 20 NEW CITY | Verified | 2/19/2004 | _ |
| | 506 W 65TH PL | | | RT-4 | 20 NEW CITY 20 ENGLEWOOD | Partially Verified | 2/15/2004 | |
| | | Owned by City | - | | | , | - | - |
| | 6421 S NORMAL BLVD | Owned by City | - | RT-4 | 20 ENGLEWOOD | Partially Verified | = | - |
| 20-21-105-042-0000 | 412 W 64TH ST | Owned by City | - | RT-4 | 20 ENGLEWOOD | Partially Verified | - | - |
| 20-21-104-023-0000 | 6315 S PARNELL AVE | Owned by City | - | PD 280 | 20 ENGLEWOOD | Partially Verified | - | - |
| 20-21-106-021-0000 | 6306 S EGGLESTON AVE | Owned by City | - | PD 280 | 20 ENGLEWOOD | Partially Verified | - | _ |
| | 410 W 62ND ST | Owned by City | - | RS-3 | 20 ENGLEWOOD | Partially Verified | - | _ |
| | 520 W 61ST PL | Owned by City | | RS-3 | 20 ENGLEWOOD | Partially Verified | | |
| | | | | | | | | |
| | 6110 S NORMAL BLVD | Owned by City | - | RS-3 | 20 ENGLEWOOD | Partially Verified | - | - |
| | 6108 S NORMAL BLVD | Owned by City | - | RS-3 | 20 ENGLEWOOD | Partially Verified | - | - |
| 20-22-205-014-0000 | 6329 S CHAMPLAIN AVE | Owned by City | - | RT-4 | 20 WOODLAWN | Verified | 10/25/1979 | - |
| 20-22-213-036-0000 | 642 E 65TH ST | Owned by City | - | RT-4 | 20 WOODLAWN | Verified | 9/27/1990 | - |
| 20-15-123-004-0000 | 5823 S PRAIRIE AVE | Owned by City | - | RM-5 | 20 WASHINGTON PARK | Verified | 3/31/1977 | _ |
| | 5144 S CARPENTER ST | Owned by City | _ | RS-3 | 20 NEW CITY | Verified | 11/30/1999 | |
| | 1408 E 65TH PL | | | RM-5 | 20 WOODLAWN | Unverified | 11,30,1333 | |
| | | Owned by City | - | | | | - | - |
| | 6405 S WOODLAWN AVE | Owned by City | - | RS-2 | 20 WOODLAWN | Unverified | - | - |
| 20-23-203-015-0000 | 6345 S DORCHESTER AVE | Owned by City | - | PD 456 | 20 WOODLAWN | Unverified | - | - |
| 20-23-101-006-0000 | 6347 S MARYLAND AVE | Owned by City | - | RM-5 | 20 WOODLAWN | Unverified | - | - |
| 20-14-317-027-0000 | 1128 E 63RD ST | Owned by City | - | PD 723 | 20 WOODLAWN | Unverified | = | - |
| 20-14-317-029-0000 | 6244 S UNIVERSITY AVE | Owned by City | - | PD 723 | 20 WOODLAWN | Unverified | - | _ |
| | 6215 S UNIVERSITY AVE | Owned by City | _ | RM-5 | 20 WOODLAWN | Unverified | _ | _ |
| | 1304 W 51ST ST | | | | | | 12/30/1999 | |
| | | | | | | | | - |
| | | Owned by City | - | B3-2 | 20 NEW CITY | Verified | 12/30/1999 | |
| 20-22-204-004-0000 | 615 E 63RD ST | Owned by City | - | B3-3 | 20 WOODLAWN | Unverified | - | - |
| 20-22-204-004-0000 | | | - | | | | - | - |
| 20-22-204-004-0000 20-15-117-009-0000 | 615 E 63RD ST | Owned by City | - | B3-3 | 20 WOODLAWN | Unverified | - - - | - |
| 20-22-204-004-0000 20-15-117-009-0000 20-16-216-042-0000 | 615 E 63RD ST 5743 S PRAIRIE AVE 5800 S PRINCETON AVE | Owned by City Owned by City Owned by City | - - - - | B3-3 RM-5 RS-3 | 20 WOODLAWN 20 WASHINGTON PARK 20 ENGLEWOOD | Unverified Unverified Unverified | | - |
| 20-22-204-004-0000 20-15-117-009-0000 20-16-216-042-0000 20-16-100-026-0000 | 615 E 63RD ST 5743 S PRAIRIE AVE 5800 S PRINCETON AVE 5631 S HALSTED ST | Owned by City Owned by City Owned by City Owned by City | - | B3-3 RM-5 RS-3 C1-2 | 20 WOODLAWN 20 WASHINGTON PARK 20 ENGLEWOOD 20 ENGLEWOOD | Unverified Unverified Unverified Unverified | 12/30/1555 - - - | |
| 20-22-204-004-0000 20-15-117-009-0000 20-16-216-042-0000 20-16-100-026-0000 20-16-120-008-0000 | 615 E 63RD ST 5743 S PRAIRIE AVE 5800 S PRINCETON AVE 5631 S HALSTED ST 5839 S HALSTED ST | Owned by City Owned by City Owned by City Owned by City Owned by City | - | B3-3 RM-5 RS-3 C1-2 M1-2 | 20 WOODLAWN 20 WASHINGTON PARK 20 ENGLEWOOD 20 ENGLEWOOD 20 ENGLEWOOD | Unverified Unverified Unverified Unverified Unverified | | |
| 20-22-204-004-0000 20-15-117-009-0000 20-16-216-042-0000 20-16-100-026-0000 20-16-120-008-0000 20-16-200-012-0000 | 615 E 63RD ST 5743 S PRAIRIE AVE 5800 S PRINCETON AVE 5631 S HALSTED ST 5839 S HALSTED ST 5529 S STEWART AVE | Owned by City Owned by City Owned by City Owned by City Owned by City Owned by City | - - - | B3-3 RM-5 RS-3 C1-2 M1-2 RS-3 | 20 WOODLAWN 20 WASHINGTON PARK 20 ENGLEWOOD 20 ENGLEWOOD 20 ENGLEWOOD 20 ENGLEWOOD | Unverified Unverified Unverified Unverified Unverified Unverified | 12/30/1355 - - - - | |
| 20-22-204-004-0000 20-15-117-009-0000 20-16-216-042-0000 20-16-100-026-0000 20-16-120-008-0000 20-16-120-0012-0000 20-16-415-012-0000 | 615 E 63RD ST 5743 S PRAIRIE AVE 5800 S PRINCETON AVE 5631 S HALSTED ST 5839 S HALSTED ST 5292 S STEWART AVE 6125 S STEWART AVE | Owned by City Owned by City Owned by City Owned by City Owned by City Owned by City Owned by City | - - - - | B3-3 RM-5 RS-3 C1-2 M1-2 RS-3 RS-3 | 20 WOODLAWN 20 WASHINGTON PARK 20 ENGLEWOOD 20 ENGLEWOOD 20 ENGLEWOOD 20 ENGLEWOOD 20 ENGLEWOOD 20 ENGLEWOOD | Unverified Unverified Unverified Unverified Unverified Unverified Unverified | | |
| 20-22-204-004-0000 20-15-117-009-0000 20-16-216-042-0000 20-16-100-026-0000 20-16-120-008-0000 20-16-200-012-0000 20-16-215-012-0000 20-16-219-043-0000 | 615 E 63RD ST 5743 S PRAIRIE AVE 5800 S PRINCETON AVE 5631 S HALSTED ST 5839 S HALSTED ST 5529 S STEWART AVE 6125 S STEWART AVE 5756 S PERRY AVE | Owned by City | - - - | B3-3 RM-5 RS-3 C1-2 M1-2 RS-3 RS-3 M1-1 | 20 WOODLAWN 20 WASHINGTON PARK 20 ENGLEWOOD 20 ENGLEWOOD 20 ENGLEWOOD 20 ENGLEWOOD 20 ENGLEWOOD 20 ENGLEWOOD 20 WASHINGTON PARK | Unverified Unverified Unverified Unverified Unverified Unverified Unverified Unverified | | |
| 20-22-204-004-0000 20-15-117-009-0000 20-16-116-042-0000 20-16-100-026-0000 20-16-120-008-0000 20-16-120-008-0000 20-16-415-012-0000 20-16-219-043-0000 20-15-123-013-0000 | 615 E 63RD ST 5743 S PRAIRIE AVE 5800 S PRINCETON AVE 5631 S HALSTED ST 5839 S HALSTED ST 5529 S STEWART AVE 6125 S STEWART AVE 5756 S PERRY AVE 5814 S CALUMET AVE | Owned by City Owned by City Owned by City Owned by City Owned by City Owned by City Owned by City | - - - - | B3-3 RM-5 RS-3 C1-2 M1-2 RS-3 RS-3 M1-1 RM-5 | 20 WOODLAWN 20 WASHINGTON PARK 20 ENGLEWOOD 20 ENGLEWOOD 20 ENGLEWOOD 20 ENGLEWOOD 20 ENGLEWOOD 20 ENGLEWOOD | Unverified | 12/30/1379 | |
| 20-22-204-004-0000 20-15-117-009-0000 20-16-116-042-0000 20-16-100-026-0000 20-16-120-008-0000 20-16-120-008-0000 20-16-415-012-0000 20-16-219-043-0000 20-15-123-013-0000 | 615 E 63RD ST 5743 S PRAIRIE AVE 5800 S PRINCETON AVE 5631 S HALSTED ST 5839 S HALSTED ST 5529 S STEWART AVE 6125 S STEWART AVE 5756 S PERRY AVE | Owned by City | - - - - | B3-3 RM-5 RS-3 C1-2 M1-2 RS-3 RS-3 M1-1 | 20 WOODLAWN 20 WASHINGTON PARK 20 ENGLEWOOD 20 ENGLEWOOD 20 ENGLEWOOD 20 ENGLEWOOD 20 ENGLEWOOD 20 ENGLEWOOD 20 WASHINGTON PARK | Unverified Unverified Unverified Unverified Unverified Unverified Unverified Unverified | 12/30/1999 | |
| 20-22-204-004-0000 20-15-117-009-0000 20-16-110-009-0000 20-16-100-026-0000 20-16-120-008-0000 20-16-120-0012-0000 20-16-219-043-0000 20-16-219-043-0000 20-15-123-013-0000 20-16-123-077-0000 | 615 E 63RD ST 5743 S PRAIRIE AVE 5800 S PRINCETON AVE 5631 S HALSTED ST 5839 S HALSTED ST 5529 S STEWART AVE 6125 S STEWART AVE 5756 S PERRY AVE 5814 S CALUMET AVE | Owned by City | - - - - | B3-3 RM-5 RS-3 C1-2 M1-2 RS-3 RS-3 M1-1 RM-5 | 20 WOODLAWN 20 WASHINGTON PARK 20 ENGLEWOOD 20 ENGLEWOOD 20 ENGLEWOOD 20 ENGLEWOOD 20 ENGLEWOOD 20 WASHINGTON PARK 20 WASHINGTON PARK | Unverified | 12/30/1399 | |
| 20-22-204-004-0000 20-15-117-009-0000 20-16-116-0042-0000 20-16-100-026-0000 20-16-120-008-0000 20-16-200-012-0000 20-16-219-043-0000 20-16-219-043-0000 20-15-123-013-0000 20-15-123-013-0000 20-16-10-0000 20-16-10-0000 | 615 E 63RD ST 5743 S PRAIRIE AVE 5800 S PRINCETON AVE 5631 S HALSTED ST 5839 S HALSTED ST 529 S STEWART AVE 6125 S STEWART AVE 5756 S PERRY AVE 5814 S CALUMET AVE 5634 S LOWE AVE | Owned by City Owned by City | - - - - | B3-3 RM-5 RS-3 C1-2 M1-2 RS-3 RS-3 M1-1 RM-5 RS-3 | 20 WOODLAWN 20 WASHINGTON PARK 20 ENGLEWOOD 20 ENGLEWOOD 20 ENGLEWOOD 20 ENGLEWOOD 20 ENGLEWOOD 20 ENGLEWOOD 20 WASHINGTON PARK 20 WASHINGTON PARK 20 ENGLEWOOD | Unverified | 11/30/1999 | |
| 20-22-204-004-0000 20-15-117-009-0000 20-16-116-042-0000 20-16-100-026-0000 20-16-120-008-0000 20-16-120-008-0000 20-16-219-043-0000 20-16-219-043-0000 20-16-122-077-0000 20-16-102-077-0000 20-16-102-075-0000 20-16-400-035-0000 | 615 E 63RD ST 5743 S PRAIRIE AVE 5800 S PRINCETON AVE 5631 S HALSTED ST 5839 S HALSTED ST 5529 S STEWART AVE 6125 S STEWART AVE 5756 S PERRY AVE 5814 S CALUMET AVE 5634 S LOWE AVE 5922 S PRINCETON AVE 341 W 59TH PL | Owned by City Owned by City | - - - - | B3-3 RM-5 RS-3 C1-2 M1-2 RS-3 RS-3 M1-1 RM-5 RS-3 RS-3 RS-3 | 20 WOODLAWN 20 WASHINGTON PARK 20 ENGLEWOOD 20 ENGLEWOOD 20 ENGLEWOOD 20 ENGLEWOOD 20 ENGLEWOOD 20 WASHINGTON PARK 20 WASHINGTON PARK 20 ENGLEWOOD 20 ENGLEWOOD 20 ENGLEWOOD 20 ENGLEWOOD | Unverified | | |
| 20-22-204-004-0000 20-15-117-009-0000 20-16-110-009-0000 20-16-100-026-0000 20-16-120-008-0000 20-16-120-008-0000 20-16-219-043-0000 20-16-219-043-0000 20-16-102-077-0000 20-16-400-035-0000 20-16-400-035-0000 20-16-418-007-0000 | 615 E 63RD ST 5743 S PRAIRIE AVE 5800 S PRINCETON AVE 5631 S HALSTED ST 5839 S HALSTED ST 5839 S TEWART AVE 6125 S STEWART AVE 6125 S STEWART AVE 5756 S PERRY AVE 5814 S CALUMET AVE 5922 S PRINCETON AVE | Owned by City | - - - - | B3-3 RM-5 RS-3 C1-2 M1-2 RS-3 RS-3 M1-1 RM-5 RS-3 RS-3 RS-3 RS-3 | 20 WOODLAWN 20 WASHINGTON PARK 20 ENGLEWOOD 20 ENGLEWOOD 20 ENGLEWOOD 20 ENGLEWOOD 20 ENGLEWOOD 20 WASHINGTON PARK 20 WASHINGTON PARK 20 ENGLEWOOD 20 ENGLEWOOD 20 ENGLEWOOD 20 ENGLEWOOD 20 ENGLEWOOD 20 ENGLEWOOD | Unverified | | |
| 20-22-204-004-0000 20-15-117-009-0000 20-16-1042-0000 20-16-100-026-0000 20-16-120-008-0000 20-16-200-012-0000 20-16-219-043-0000 20-16-219-043-0000 20-15-123-013-0000 20-16-400-035-0000 20-16-402-005-0000 20-16-403-0000 | 615 E 63RD ST 5743 S PRAIRIE AVE 5800 S PRINCETON AVE 5631 S HALSTED ST 5839 S HALSTED ST 5529 S STEWART AVE 6125 S STEWART AVE 6125 S STEWART AVE 5756 S PERRY AVE 5814 S CALUMET AVE 5634 S LOWE AVE 5922 S PRINCETON AVE 341 W 59TH PL 6159 S PRINCETON AVE 5945 S PRINCETON AVE | Owned by City | - - - - | B3-3 RM-5 RS-3 C1-2 M1-2 RS-3 RS-3 M1-1 RM-5 RS-3 RS-3 RS-3 RS-3 RS-3 | 20 WOODLAWN 20 WASHINGTON PARK 20 ENGLEWOOD 20 ENGLEWOOD 20 ENGLEWOOD 20 ENGLEWOOD 20 ENGLEWOOD 20 WASHINGTON PARK 20 WASHINGTON PARK 20 ENGLEWOOD | Unverified | | |
| 20-22-204-004-0000 20-15-117-009-0000 20-16-110-0026-0000 20-16-100-026-0000 20-16-120-008-0000 20-16-120-008-0000 20-16-219-043-0000 20-16-219-043-0000 20-16-122-077-0000 20-16-102-077-0000 20-16-418-007-0000 20-16-418-007-0000 20-16-4107-0000 20-16-407-020-0000 20-16-407-020-0000 | 615 E 63RD ST 5743 S PRAIRIE AVE 5800 S PRINCETON AVE 5831 S HALSTED ST 5839 S HALSTED ST 5529 S STEWART AVE 6125 S STEWART AVE 5756 S PERRY AVE 5814 S CALUMET AVE 5824 S LOWE AVE 5922 S PRINCETON AVE 341 W 59TH PL 6159 S PRINCETON AVE 5945 S PRINCETON AVE 326 W 60TH PL | Owned by City | | B3-3 RM-5 RS-3 C1-2 M1-2 RS-3 RS-3 M1-1 RM-5 RS-3 RS-3 RS-3 RS-3 RS-3 RS-3 | 20 WOODLAWN 20 WASHINGTON PARK 20 ENGLEWOOD 20 ENGLEWOOD 20 ENGLEWOOD 20 ENGLEWOOD 20 ENGLEWOOD 20 WASHINGTON PARK 20 WASHINGTON PARK 20 ENGLEWOOD | Unverified | | |
| 20-22-204-004-0000 20-15-117-009-0000 20-16-110-009-0000 20-16-100-026-0000 20-16-120-008-0000 20-16-120-008-0000 20-16-219-043-0000 20-16-219-043-0000 20-16-219-043-0000 20-16-400-035-0000 20-16-400-035-0000 20-16-408-0000 20-16-418-007-0000 20-16-403-004-0000 20-16-403-004-0000 20-16-413-019-0000 | 615 E 63RD ST 5743 S PRAIRIE AVE 5800 S PRINCETON AVE 5631 S HALSTED ST 5839 S HALSTED ST 5839 S TALSMART AVE 6125 S STEWART AVE 6125 S STEWART AVE 5756 S PERRY AVE 5814 S CALUMET AVE 5634 S LOWE AVE 5922 S PRINCETON AVE 341 W 591H PL 6159 S PRINCETON AVE 5945 S PRINCETON AVE 5945 S PRINCETON AVE 5945 S PRINCETON AVE 5945 S PRINCETON AVE 5364 W 60TH PL 6110 S LANGLEY AVE | Owned by City | - - - - | B3-3 RM-5 RS-3 C1-2 RS-3 RS-3 RM-1 RM-5 RS-3 RS-3 RS-3 RS-3 RS-3 RS-3 RS-3 RS-3 | 20 WOODLAWN 20 WASHINGTON PARK 20 ENGLEWOOD 20 ENGLEWOOD 20 ENGLEWOOD 20 ENGLEWOOD 20 ENGLEWOOD 20 WASHINGTON PARK 20 WASHINGTON PARK 20 ENGLEWOOD | Unverified | | |
| 20-22-204-004-0000 20-15-117-009-0000 20-16-110-009-0000 20-16-100-026-0000 20-16-120-008-0000 20-16-120-0010 20-16-120-0010 20-16-120-0010 20-16-120-0010 20-16-120-0010 20-16-120-0010 20-16-120-0010 20-16-120-0010 20-16-400-035-0000 20-16-402-005-0000 20-16-403-004-0000 20-16-403-004-0000 20-16-413-019-00000 20-15-413-019-00000 20-15-421-031-00000 | 615 E 63RD ST 5743 S PRAIRIE AVE 5800 S PRINCETON AVE 5631 S HALSTED ST 5839 S HALSTED ST 5839 S TEWART AVE 6125 S STEWART AVE 6125 S STEWART AVE 5756 S PERRY AVE 5814 S CALUMET AVE 5634 S LOWE AVE 5922 S PRINCETON AVE 341 W 59TH PL 6159 S PRINCETON AVE 5945 S PRINCETON AVE 5945 S PRINCETON AVE 5946 S PRINCETON AVE 5947 S PRINCETON AVE 5947 S PRINCETON AVE 5948 S PRINCETON AVE 5948 S PRINCETON AVE 5948 S PRINCETON AVE 5948 S PRINCETON AVE | Owned by City | | B3-3 RM-5 RS-3 C1-2 M1-2 RS-3 RS-3 RS-3 RS-3 RS-3 RS-3 RS-3 RS-3 | 20 WOODLAWN 20 WASHINGTON PARK 20 ENGLEWOOD 20 ENGLEWOOD 20 ENGLEWOOD 20 ENGLEWOOD 20 ENGLEWOOD 20 WASHINGTON PARK 20 WASHINGTON PARK 20 WASHINGTON PARK 20 ENGLEWOOD | Unverified | | - |
| 20-22-204-004-0000 20-15-117-009-0000 20-16-116-042-0000 20-16-100-026-0000 20-16-120-008-0000 20-16-120-008-0000 20-16-415-012-0000 20-16-415-012-0000 20-16-415-012-0000 20-16-4102-097-0000 20-16-4102-097-0000 20-16-418-007-0000 20-16-418-007-0000 20-16-413-019-0000 20-15-413-019-0000 20-15-413-019-0000 20-15-413-019-0000 20-15-413-019-0000 20-15-413-019-0000 | 615 E 63RD ST 5743 S PRAIRIE AVE 5800 S PRINCETON AVE 5631 S HALSTED ST 5839 S HALSTED ST 5529 S STEWART AVE 5125 S STEWART AVE 5756 S PERRY AVE 5814 S CALUMET AVE 5824 S LOWE AVE 5922 S PRINCETON AVE 341 W 59TH PL 6159 S PRINCETON AVE 326 W 60TH PL 6110 S LANGLEY AVE 652 E 63RD ST 330 W 59TH PL | Owned by City | | B3-3 RM-5 RS-3 C1-2 M1-2 RS-3 M1-1 RM-5 RS-3 RS-3 RS-3 RS-3 RS-3 RS-3 RS-3 RS-3 | 20 WOODLAWN 20 WASHINGTON PARK 20 ENGLEWOOD 20 ENGLEWOOD 20 ENGLEWOOD 20 ENGLEWOOD 20 ENGLEWOOD 20 WASHINGTON PARK 20 ENGLEWOOD | Unverified | | - |
| 20-22-204-004-0000 20-15-117-009-0000 20-16-116-042-0000 20-16-100-026-0000 20-16-120-008-0000 20-16-120-008-0000 20-16-415-012-0000 20-16-415-012-0000 20-16-415-012-0000 20-16-4102-097-0000 20-16-4102-095-0000 20-16-418-007-0000 20-16-418-007-0000 20-16-413-019-0000 20-15-413-019-0000 20-15-413-019-0000 20-15-413-019-0000 20-15-413-019-0000 | 615 E 63RD ST 5743 S PRAIRIE AVE 5800 S PRINCETON AVE 5631 S HALSTED ST 5839 S HALSTED ST 5839 S TEWART AVE 6125 S STEWART AVE 6125 S STEWART AVE 5756 S PERRY AVE 5814 S CALUMET AVE 5634 S LOWE AVE 5922 S PRINCETON AVE 341 W 59TH PL 6159 S PRINCETON AVE 5945 S PRINCETON AVE 5945 S PRINCETON AVE 5946 S PRINCETON AVE 5947 S PRINCETON AVE 5947 S PRINCETON AVE 5948 S PRINCETON AVE 5948 S PRINCETON AVE 5948 S PRINCETON AVE 5948 S PRINCETON AVE | Owned by City | | B3-3 RM-5 RS-3 C1-2 M1-2 RS-3 RS-3 RS-3 RS-3 RS-3 RS-3 RS-3 RS-3 | 20 WOODLAWN 20 WASHINGTON PARK 20 ENGLEWOOD 20 ENGLEWOOD 20 ENGLEWOOD 20 ENGLEWOOD 20 ENGLEWOOD 20 WASHINGTON PARK 20 WASHINGTON PARK 20 WASHINGTON PARK 20 ENGLEWOOD | Unverified | | - |
| 20-22-204-004-0000 20-15-117-009-0000 20-16-110-009-0000 20-16-100-026-0000 20-16-120-008-0000 20-16-120-008-0000 20-16-219-043-0000 20-16-219-043-0000 20-16-219-043-0000 20-16-403-0000 20-16-403-0000 20-16-403-0000 20-16-403-004-0000 20-16-431-019-0000 20-16-431-019-0000 20-15-431-019-0000 20-15-431-019-0000 20-16-431-019-0000 20-16-431-019-0000 20-16-431-019-0000 20-16-431-019-0000 20-16-431-019-0000 20-16-431-019-0000 20-16-431-019-0000 | 615 E 63RD ST 5743 S PRAIRIE AVE 5800 S PRINCETON AVE 5631 S HALSTED ST 5839 S HALSTED ST 5529 S STEWART AVE 5125 S STEWART AVE 5756 S PERRY AVE 5814 S CALUMET AVE 5824 S LOWE AVE 5922 S PRINCETON AVE 341 W 59TH PL 6159 S PRINCETON AVE 326 W 60TH PL 6110 S LANGLEY AVE 652 E 63RD ST 330 W 59TH PL | Owned by City | | B3-3 RM-5 RS-3 C1-2 M1-2 RS-3 M1-1 RM-5 RS-3 RS-3 RS-3 RS-3 RS-3 RS-3 RS-3 RS-3 | 20 WOODLAWN 20 WASHINGTON PARK 20 ENGLEWOOD 20 ENGLEWOOD 20 ENGLEWOOD 20 ENGLEWOOD 20 ENGLEWOOD 20 WASHINGTON PARK 20 ENGLEWOOD | Unverified | | - |
| 20-22-204-004-0000 20-15-117-009-0000 20-16-117-009-0000 20-16-100-026-0000 20-16-120-008-0000 20-16-120-008-0000 20-16-120-008-0000 20-16-129-004-0000 20-16-129-004-0000 20-16-129-007-0000 20-16-102-007-0000 20-16-402-005-0000 20-16-407-0000 20-16-407-0000 20-16-407-0000 20-16-407-0000 20-16-400-0000 20-16-400-0000 20-16-400-0000 20-16-400-0000 20-16-400-0000 20-16-400-0000 20-18-12-001-0000 20-08-124-001-0000 | 615 E 63RD ST 5743 S PRAIRIE AVE 5800 S PRINCETON AVE 5631 S HALSTED ST 5839 S HALSTED ST 5839 S THAWART AVE 6125 S STEWART AVE 6125 S STEWART AVE 5756 S PERRY AVE 5814 S CALUMET AVE 5634 S LOWE AVE 5922 S PRINCETON AVE 341 W 59TH P L 6159 S PRINCETON AVE 5945 S PRINCETON AVE 5945 S PRINCETON AVE 5945 S PRINCETON AVE 5945 S PRINCETON AVE 5045 C SARD ST 330 W 59TH P L 5001 S ASHLAND AVE | Owned by City | | B3-3 RM-5 RS-3 RS-3 C1-2 M1-2 RS-3 M1-1 RM-5 RS-3 RS-3 RS-3 RS-3 RS-3 RS-3 RS-3 RS-3 | 20 WOODLAWN 20 WASHINGTON PARK 20 ENGLEWOOD 20 ENGLEWOOD 20 ENGLEWOOD 20 ENGLEWOOD 20 ENGLEWOOD 20 WASHINGTON PARK 20 WASHINGTON PARK 20 ENGLEWOOD 20 WOODLAWN 20 WOODLAWN 20 ROBEWOOD 20 ENGLEWOOD 20 ENGLEWOOD | Unverified | | - |
| 20-22-204-004-0000 20-15-117-009-0000 20-16-117-009-0000 20-16-100-026-0000 20-16-120-008-0000 20-16-120-008-0000 20-16-120-008-0000 20-16-415-012-0000 20-16-415-012-0000 20-16-412-017-0000 20-16-400-035-0000 20-16-400-035-0000 20-16-418-007-0000 20-16-418-007-0000 20-16-418-007-0000 20-16-418-007-0000 20-15-413-019-0000 20-15-413-019-0000 20-15-421-031-0000 20-16-421-001-0000 20-08-124-001-0000 20-08-124-001-0000 20-08-124-001-0000 | 615 E 63RD ST 5743 S PRAIRIE AVE 5800 S PRINCETON AVE 5631 S HALSTED ST 5839 S HALSTED ST 5529 S STEWART AVE 6125 S STEWART AVE 5756 S PERRY AVE 5814 S CALUMET AVE 5824 S LOWE AVE 5922 S PRINCETON AVE 341 W 59TH PL 6159 S PRINCETON AVE 326 W 60TH PL 6110 S LANGLEY AVE 652 E 63RD ST 330 W 59TH PL 5001 S ASHLAND AVE 5049 S ASHLAND AVE 5049 S ASHLAND AVE | Owned by City | | B3-3 RM-5 RS-3 C1-2 M1-2 RS-3 RS-3 RM-1 RM-5 RS-3 RS-3 RS-3 RS-3 RS-3 RS-3 RS-3 RS-3 | 20 WOODLAWN 20 WASHINGTON PARK 20 ENGLEWOOD 20 ENGLEWOOD 20 ENGLEWOOD 20 ENGLEWOOD 20 ENGLEWOOD 20 ENGLEWOOD 20 WASHINGTON PARK 20 ENGLEWOOD 20 WOODLAWN 20 WOODLAWN 20 ENGLEWOOD 20 NEW CITY 20 NEW CITY | Unverified | | - |
| 20-22-204-004-0000 20-15-117-009-0000 20-16-110-009-0000 20-16-100-026-0000 20-16-120-008-0000 20-16-120-008-0000 20-16-219-003-0000 20-16-219-003-0000 20-16-219-003-0000 20-16-419-007-0000 20-16-400-035-0000 20-16-400-035-0000 20-16-403-004-0000 20-16-418-007-0000 20-16-431-019-0000 20-15-431-019-0000 20-15-421-031-0000 20-15-421-031-0000 20-18-421-031-0000 20-08-124-001-0000 20-08-124-001-0000 20-08-124-001-0000 20-08-125-001-0000 20-08-125-001-0000 | 615 E 63RD ST 5743 S PRAIRIE AVE 5800 S PRINCETON AVE 5631 S HALSTED ST 5839 S HALSTED ST 5839 S THAWART AVE 6125 S STEWART AVE 6125 S STEWART AVE 6125 S STEWART AVE 5756 S PERRY AVE 5814 S CALUMET AVE 5634 S LOWE AVE 5922 S PRINCETON AVE 341 W 59TH P L 6159 S PRINCETON AVE 5945 S PRINCETON AVE 236 W 60TH P L 6110 S LANGLEY AVE 652 E 63RD ST 330 W 59TH P L 5001 S ASHLAND AVE 5049 S ASHLAND AVE 5144 W 515T ST 4951 S HALSTED ST | Owned by City | | B3-3 RM-5 RS-3 C1-2 M1-2 RS-3 RS-3 RS-3 RS-3 RS-3 RS-3 RS-3 RS-3 RS-3 RS-3 RS-3 RS-3 RS-3 RS-3 RS-3 RS-3 RS-3 RS-3 RS-3 RS-3 RS-3 RS-3 RS-3 RS-3 RS-3 RS-3 RS-3 RS-3 RS-3 RS-3 RS-3 RS-3 RS-3 RS-3 RS-3 RS-3 RS-3 RS-3 RS-3 RS-3 RS-3 RS-3 RS-3 RS-3 RS-3 RS-3 RS-3 RS-3 RS-3 RS-3 RS-3 RS-3 RS-3 RS-3 RS-3 RS-3 RS-3 RS-3 RS-3 RS-3 RS-3 RS-3 RS-3 RS-3 RS-3 RS-3 RS-3 RS-3 RS-3 RS-3 RS-3 RS-3 RS-3 RS-3 RS-3 RS-3 RS-3 RS-3 RS-3 RS-3 RS-3 RS-3 RS-3 RS-3 RS-3 RS-3 RS-3 RS-3 RS-3 RS-3 RS-3 RS-3 RS-3 RS-3 RS-3 RS-3 RS-3 RS-3 RS-3 RS-3 RS-3 RS-3 RS-3 RS-3 RS-3 RS-3 RS-3 RS-3 RS-3 RS-3 RS-3 RS-3 RS-3 RS-3 RS-3 RS-3 RS-3 RS-3 RS-3 RS-3 RS-3 RS-3 RS-3 RS-3 RS-3 RS-3 RS-3 RS-3 RS-3 RS-3 RS-3 RS-3 RS-3 RS-3 RS-3 RS-3 RS-3 RS-3 RS-3 RS-3 RS-3 RS-3 RS-3 RS-3 RS-3 RS-3 RS-3 RS-3 RS-3 RS-3 RS-3 RS-3 RS-3 RS-3 RS-3 RS-3 RS-3 RS-3 RS-3 RS-3 RS-3 RS-3 RS-3 RS-3 RS-3 RS-3 RS-3 RS-3 RS-3 RS-3 RS-3 RS-3 RS-3 RS-3 RS-3 RS-3 RS-3 RS-3 RS-3 RS-3 RS-3 RS-3 RS-3 RS-3 RS-3 RS-3 RS-3 RS-3 RS-3 RS-3 RS-3 RS-3 RS-3 RS-3 RS-3 RS-3 RS-3 RS-3 RS-3 RS-3 RS-3 RS-3 RS-3 RS-3 RS-3 RS-3 RS-3 RS-3 RS-3 RS-3 RS-3 RS-3 RS-3 RS-3 RS-3 RS-3 RS-3 RS-3 RS-3 RS-3 RS-3 RS-3 RS-3 RS-3 RS-3 RS-3 RS-3 RS-3 RS-3 RS-3 RS-3 RS-3 RS-3 RS-3 RS-3 RS-3 RS-3 RS-3 RS-3 RS-3 RS-3 RS-3 RS-3 RS-3 RS-3 RS-3 RS-3 RS-3 RS-3 RS-3 RS-3 RS-3 RS-3 RS-3 RS-3 RS-3 RS-3 RS-3 RS-3 RS-3 RS-3 RS-3 RS-3 RS-3 RS-3 RS-3 RS-3 RS-3 RS-3 RS-3 RS-3 RS-3 RS-3 RS-3 RS-3 RS-3 RS-3 RS-3 RS-3 RS-3 RS-3 RS-3 RS-3 RS-3 RS-3 RS-3 RS-3 RS-3 RS-3 RS-3 RS-3 RS-3 RS-3 RS-3 RS-3 RS-3 RS-3 RS-3 RS-3 RS-3 RS-3 RS-3 RS-3 RS-3 RS-3 RS-3 RS-3 RS-3 RS-3 RS-3 RS-3 RS-3 RS-3 RS-3 RS-3 RS-3 RS-3 RS-3 RS-3 RS-3 RS-3 RS-3 RS-3 RS-3 RS-3 RS-3 RS-3 RS-3 RS-3 RS-3 RS-3 RS-3 RS-3 RS-3 RS-3 RS-3 | 20 WOODLAWN 20 WASHINGTON PARK 20 ENGLEWOOD 20 ENGLEWOOD 20 ENGLEWOOD 20 ENGLEWOOD 20 ENGLEWOOD 20 WASHINGTON PARK 20 WASHINGTON PARK 20 ENGLEWOOD 20 WOODLAWN 20 WOODLAWN 20 WOODLAWN 20 WOODLAWN 20 ENGLEWOOD 20 NEW CITY 20 NEW CITY 20 NEW CITY | Unverified | | - |
| 20-22-204-004-0000 20-15-117-009-0000 20-16-110-0026-0000 20-16-120-008-0000 20-16-120-008-0000 20-16-120-008-0000 20-16-120-008-0000 20-16-129-043-0000 20-15-123-013-0000 20-16-129-077-0000 20-16-102-077-0000 20-16-408-007-0000 20-16-418-007-0000 20-16-418-007-0000 20-16-418-007-0000 20-16-418-007-0000 20-16-418-007-0000 20-16-418-007-0000 20-16-418-007-0000 20-16-418-009-0000 20-18-13-109-0000 20-18-13-109-0000 20-18-13-019-0000 20-18-13-019-0000 20-18-13-019-0000 20-08-124-001-0000 20-08-124-001-0000 20-08-121-0010-0000 20-08-121-0010-00000 20-08-121-0010-00000 20-08-121-006-0000 | 615 E 63RD ST 5743 S PRAIRIE AVE 5800 S PRINCETON AVE 5631 S HALSTED ST 5839 S HALSTED ST 5529 S STEWART AVE 6125 S STEWART AVE 5756 S PERRY AVE 5814 S CALUMET AVE 5924 S PRINCETON AVE 5922 S PRINCETON AVE 341 W 59TH PL 6139 S PRINCETON AVE 326 W 60TH PL 6110 S LANGLEY AVE 652 E 63RD ST 330 W 59TH PL 5011 S ASHLAND AVE 5049 S ASHLAND AVE 5049 S ASHLAND AVE 5049 S ASHLAND AVE 5151 W 515T ST 4951 S HALSTED ST 4951 S HALSTED ST | Owned by City | | B3-3 RM-5 RS-3 C1-2 M1-2 RS-3 RS-3 RM-1 RM-5 RS-3 RS-3 RS-3 RS-3 RS-3 RS-3 RS-3 RS-3 | 20 WOODLAWN 20 WASHINGTON PARK 20 ENGLEWOOD 20 NEW CITY 20 NEW CITY 20 NEW CITY 20 NEW CITY | Unverified | | - |
| 20-22-204-004-0000 20-15-117-009-0000 20-16-117-009-0000 20-16-100-026-0000 20-16-120-008-0000 20-16-120-008-0000 20-16-129-004-0000 20-16-415-012-0000 20-16-415-012-0000 20-16-412-017-0000 20-16-4102-077-0000 20-16-4102-005-0000 20-16-418-007-0000 20-16-418-007-0000 20-16-418-007-0000 20-16-418-007-0000 20-15-413-019-0000 20-15-413-019-0000 20-15-421-031-0000 20-16-421-001-0000 20-08-124-001-0000 20-08-125-041-0000 20-08-125-041-0000 20-08-110-08-0000 20-08-110-06-0000 20-08-110-06-0000 20-08-110-06-0000 | 615 E 63RD ST 5743 S PRAIRIE AVE 5800 S PRINCETON AVE 5631 S HALSTED ST 5839 S HALSTED ST 5839 S TEWART AVE 6125 S STEWART AVE 5756 S PERRY AVE 5814 S CALUMET AVE 5834 S LOWE AVE 5922 S PRINCETON AVE 341 W 59TH PL 6159 S PRINCETON AVE 346 W 60TH PL 6110 S LANGLEY AVE 652 E 63RD ST 330 W 59TH PL 5001 S ASHLAND AVE 5049 S ASHLAND AVE 5049 S ASHLAND AVE 1514 W 515T ST 4951 S HALSTED ST 4952 S LOOMIS BLVD | Owned by City | | B3-3 RM-5 RS-3 C1-2 M1-2 RS-3 RS-3 RM-1 RM-5 RS-3 RS-3 RS-3 RS-3 RS-3 RS-3 RS-3 RS-3 | 20 WOODLAWN 20 WASHINGTON PARK 20 ENGLEWOOD 20 ENGLEWOOD 20 ENGLEWOOD 20 ENGLEWOOD 20 ENGLEWOOD 20 ENGLEWOOD 20 WASHINGTON PARK 20 ENGLEWOOD 20 WOODLAWN 20 WOODLAWN 20 WOODLAWN 20 WOODLAWN 20 ENGLEWOOD 20 NEW CITY 20 NEW CITY 20 NEW CITY 20 NEW CITY | Unverified | | - |
| 20-22-204-004-0000 20-15-117-009-0000 20-16-1107-009-0000 20-16-100-026-0000 20-16-120-008-0000 20-16-120-008-0000 20-16-120-008-0000 20-16-219-043-0000 20-16-219-043-0000 20-16-219-043-0000 20-16-400-035-0000 20-16-400-035-0000 20-16-403-004-0000 20-16-438-004-0000 20-16-438-004-0000 20-16-431-019-0000 20-15-421-031-0000 20-15-421-031-0000 20-16-407-0000 20-16-407-0000 20-16-407-0000 20-16-407-0000 20-16-407-0000 20-16-407-0000 20-16-407-0000 20-16-407-0000 20-16-407-0000 20-16-407-0000 20-16-407-0000 20-16-407-0000 20-16-407-0000 20-16-407-0000 20-16-407-0000 20-16-407-0000 20-16-407-0000 20-16-407-0000 20-16-407-0000 20-16-407-0000 20-16-407-0000 20-16-407-0000 20-16-407-0000 20-16-407-0000 | 615 E 63RD ST 5743 S PRAIRIE AVE 5800 S PRINCETON AVE 5631 S HALSTED ST 5839 S HALSTED ST 5839 S THAWART AVE 6125 S STEWART AVE 6125 S STEWART AVE 6125 S STEWART AVE 5756 S PERRY AVE 5844 S CALUMET AVE 5634 S LOWE AVE 5992 S PRINCETON AVE 391 W 5911 P L 6159 S PRINCETON AVE 3945 S PRINCETON AVE 326 W 6071 P L 6110 S LANGLEY AVE 652 E 63RD ST 330 W 5911 P L 5001 S ASHLAND AVE 5049 S ASHLAND AVE 5144 W 515T ST 4951 S HALSTED ST 4952 S LOOMIS BLVD 4757 S THROOP ST | Owned by City | | B3-3 RM-5 RS-3 C1-2 M1-2 RS-3 RS-3 RS-3 RS-3 RS-3 RS-3 RS-3 RS-3 RS-3 RS-3 RS-3 RS-3 RS-3 RS-3 RS-3 RS-3 RS-3 RS-3 RS-3 RS-3 RS-3 RS-3 RS-3 RS-3 RS-3 RS-3 RS-3 RS-3 RS-3 RS-3 RS-3 RS-3 RS-3 RS-3 RS-3 RS-3 RS-3 RS-3 RS-3 RS-3 RS-3 RS-3 RS-3 RS-3 RS-3 RS-3 RS-3 RS-3 RS-3 RS-3 RS-3 RS-3 RS-3 RS-3 RS-3 RS-3 RS-3 RS-3 RS-3 RS-3 RS-3 RS-3 RS-3 RS-3 RS-3 RS-3 RS-3 RS-3 RS-3 RS-3 RS-3 RS-3 RS-3 RS-3 RS-3 RS-3 RS-3 RS-3 RS-3 RS-3 RS-3 RS-3 RS-3 RS-3 RS-3 RS-3 RS-3 RS-3 RS-3 RS-3 RS-3 RS-3 RS-3 RS-3 RS-3 RS-3 RS-3 RS-3 RS-3 RS-3 RS-3 RS-3 RS-3 RS-3 RS-3 RS-3 RS-3 RS-3 RS-3 RS-3 RS-3 RS-3 RS-3 RS-3 RS-3 RS-3 RS-3 RS-3 RS-3 RS-3 RS-3 RS-3 RS-3 RS-3 RS-3 RS-3 RS-3 RS-3 RS-3 RS-3 RS-3 RS-3 RS-3 RS-3 RS-3 RS-3 RS-3 RS-3 RS-3 RS-3 RS-3 RS-3 RS-3 RS-3 RS-3 RS-3 RS-3 RS-3 RS-3 RS-3 RS-3 RS-3 RS-3 RS-3 RS-3 RS-3 RS-3 RS-3 RS-3 RS-3 RS-3 RS-3 RS-3 RS-3 RS-3 RS-3 RS-3 RS-3 RS-3 RS-3 RS-3 RS-3 RS-3 RS-3 RS-3 RS-3 RS-3 RS-3 RS-3 RS-3 RS-3 RS-3 RS-3 RS-3 RS-3 RS-3 RS-3 RS-3 RS-3 RS-3 RS-3 RS-3 RS-3 RS-3 RS-3 RS-3 RS-3 RS-3 RS-3 RS-3 RS-3 RS-3 RS-3 RS-3 RS-3 RS-3 RS-3 RS-3 RS-3 RS-3 RS-3 RS-3 RS-3 RS-3 RS-3 RS-3 RS-3 RS-3 RS-3 RS-3 RS-3 RS-3 RS-3 RS-3 RS-3 RS-3 RS-3 RS-3 RS-3 RS-3 RS-3 RS-3 RS-3 RS-3 RS-3 RS-3 RS-3 RS-3 RS-3 RS-3 RS-3 RS-3 RS-3 RS-3 RS-3 RS-3 RS-3 RS-3 RS-3 RS-3 RS-3 RS-3 RS-3 RS-3 RS-3 RS-3 RS-3 RS-3 RS-3 RS-3 RS-3 RS-3 RS-3 RS-3 RS-3 RS-3 RS-3 RS-3 RS-3 RS-3 RS-3 RS-3 RS-3 RS-3 RS-3 RS-3 RS-3 RS-3 RS-3 RS-3 RS-3 RS-3 RS-3 RS-3 RS-3 RS-3 RS-3 RS-3 RS-3 RS-3 RS-3 RS-3 RS-3 RS-3 RS-3 RS-3 RS-3 RS-3 RS-3 RS-3 RS-3 RS-3 RS-3 RS-3 RS-3 RS-3 RS-3 RS-3 RS-3 RS-3 RS-3 RS-3 RS-3 RS-3 RS-3 RS-3 RS-3 RS-3 RS-3 RS-3 RS-3 RS-3 RS-3 RS-3 RS-3 RS-3 RS-3 RS-3 RS-3 RS-3 RS-3 RS-3 RS-3 RS-3 RS-3 RS-3 | 20 WOODLAWN 20 WASHINGTON PARK 20 ENGLEWOOD 20 ENGLEWOOD 20 ENGLEWOOD 20 ENGLEWOOD 20 ENGLEWOOD 20 WASHINGTON PARK 20 WASHINGTON PARK 20 ENGLEWOOD 20 WOODLAWN 20 WOODLAWN 20 WOODLAWN 20 WOODLAWN 20 POOLOWING 20 ENGLEWOOD 20 NEW CITY | Unverified | | - |
| 20-22-204-004-0000 20-15-117-009-0000 20-16-1107-009-0000 20-16-100-026-0000 20-16-120-008-0000 20-16-120-008-0000 20-16-120-008-0000 20-16-219-043-0000 20-16-219-043-0000 20-16-219-043-0000 20-16-400-035-0000 20-16-400-035-0000 20-16-403-004-0000 20-16-438-004-0000 20-16-438-004-0000 20-16-431-019-0000 20-15-421-031-0000 20-15-421-031-0000 20-16-407-0000 20-16-407-0000 20-16-407-0000 20-16-407-0000 20-16-407-0000 20-16-407-0000 20-16-407-0000 20-16-407-0000 20-16-407-0000 20-16-407-0000 20-16-407-0000 20-16-407-0000 20-16-407-0000 20-16-407-0000 20-16-407-0000 20-16-407-0000 20-16-407-0000 20-16-407-0000 20-16-407-0000 20-16-407-0000 20-16-407-0000 20-16-407-0000 20-16-407-0000 20-16-407-0000 | 615 E 63RD ST 5743 S PRAIRIE AVE 5800 S PRINCETON AVE 5631 S HALSTED ST 5839 S HALSTED ST 5839 S TEWART AVE 6125 S STEWART AVE 5756 S PERRY AVE 5814 S CALUMET AVE 5834 S LOWE AVE 5922 S PRINCETON AVE 341 W 59TH PL 6159 S PRINCETON AVE 346 W 60TH PL 6110 S LANGLEY AVE 652 E 63RD ST 330 W 59TH PL 5001 S ASHLAND AVE 5049 S ASHLAND AVE 5049 S ASHLAND AVE 1514 W 515T ST 4951 S HALSTED ST 4952 S LOOMIS BLVD | Owned by City | | B3-3 RM-5 RS-3 C1-2 M1-2 RS-3 RS-3 RM-1 RM-5 RS-3 RS-3 RS-3 RS-3 RS-3 RS-3 RS-3 RS-3 | 20 WOODLAWN 20 WASHINGTON PARK 20 ENGLEWOOD 20 ENGLEWOOD 20 ENGLEWOOD 20 ENGLEWOOD 20 ENGLEWOOD 20 ENGLEWOOD 20 WASHINGTON PARK 20 ENGLEWOOD 20 WOODLAWN 20 WOODLAWN 20 WOODLAWN 20 WOODLAWN 20 ENGLEWOOD 20 NEW CITY 20 NEW CITY 20 NEW CITY 20 NEW CITY | Unverified | | - |
| 20-22-204-004-0000 20-15-117-009-0000 20-16-110-0026-0000 20-16-100-026-0000 20-16-120-008-0000 20-16-120-008-0000 20-16-120-008-0000 20-16-415-012-0000 20-16-415-012-0000 20-16-129-043-0000 20-16-129-043-0000 20-16-102-077-0000 20-16-418-007-0000 20-16-418-007-0000 20-16-418-007-0000 20-16-418-007-0000 20-16-418-007-0000 20-16-418-007-0000 20-16-418-007-0000 20-16-418-007-0000 20-16-418-001-0000 20-16-400-019-0000 20-16-400-019-0000 20-08-124-001-0000 20-08-124-001-0000 20-08-121-046-0000 20-08-121-046-0000 20-08-111-008-0000 20-08-111-008-0000 20-08-130-0010-0000 20-08-130-0010-00000 20-08-130-0010-00000 20-08-130-0010-00000000000000000000000000 | 615 E 63RD ST 5743 S PRAIRIE AVE 5800 S PRINCETON AVE 5631 S HALSTED ST 5839 S HALSTED ST 5839 S THAWART AVE 6125 S STEWART AVE 6125 S STEWART AVE 6125 S STEWART AVE 5756 S PERRY AVE 5844 S CALUMET AVE 5634 S LOWE AVE 5992 S PRINCETON AVE 391 W 5911 P L 6159 S PRINCETON AVE 3945 S PRINCETON AVE 326 W 6071 P L 6110 S LANGLEY AVE 652 E 63RD ST 330 W 5911 P L 5001 S ASHLAND AVE 5049 S ASHLAND AVE 5144 W 515T ST 4951 S HALSTED ST 4952 S LOOMIS BLVD 4757 S THROOP ST | Owned by City | | B3-3 RM-5 RS-3 C1-2 M1-2 RS-3 RS-3 RS-3 RS-3 RS-3 RS-3 RS-3 RS-3 RS-3 RS-3 RS-3 RS-3 RS-3 RS-3 RS-3 RS-3 RS-3 RS-3 RS-3 RS-3 RS-3 RS-3 RS-3 RS-3 RS-3 RS-3 RS-3 RS-3 RS-3 RS-3 RS-3 RS-3 RS-3 RS-3 RS-3 RS-3 RS-3 RS-3 RS-3 RS-3 RS-3 RS-3 RS-3 RS-3 RS-3 RS-3 RS-3 RS-3 RS-3 RS-3 RS-3 RS-3 RS-3 RS-3 RS-3 RS-3 RS-3 RS-3 RS-3 RS-3 RS-3 RS-3 RS-3 RS-3 RS-3 RS-3 RS-3 RS-3 RS-3 RS-3 RS-3 RS-3 RS-3 RS-3 RS-3 RS-3 RS-3 RS-3 RS-3 RS-3 RS-3 RS-3 RS-3 RS-3 RS-3 RS-3 RS-3 RS-3 RS-3 RS-3 RS-3 RS-3 RS-3 RS-3 RS-3 RS-3 RS-3 RS-3 RS-3 RS-3 RS-3 RS-3 RS-3 RS-3 RS-3 RS-3 RS-3 RS-3 RS-3 RS-3 RS-3 RS-3 RS-3 RS-3 RS-3 RS-3 RS-3 RS-3 RS-3 RS-3 RS-3 RS-3 RS-3 RS-3 RS-3 RS-3 RS-3 RS-3 RS-3 RS-3 RS-3 RS-3 RS-3 RS-3 RS-3 RS-3 RS-3 RS-3 RS-3 RS-3 RS-3 RS-3 RS-3 RS-3 RS-3 RS-3 RS-3 RS-3 RS-3 RS-3 RS-3 RS-3 RS-3 RS-3 RS-3 RS-3 RS-3 RS-3 RS-3 RS-3 RS-3 RS-3 RS-3 RS-3 RS-3 RS-3 RS-3 RS-3 RS-3 RS-3 RS-3 RS-3 RS-3 RS-3 RS-3 RS-3 RS-3 RS-3 RS-3 RS-3 RS-3 RS-3 RS-3 RS-3 RS-3 RS-3 RS-3 RS-3 RS-3 RS-3 RS-3 RS-3 RS-3 RS-3 RS-3 RS-3 RS-3 RS-3 RS-3 RS-3 RS-3 RS-3 RS-3 RS-3 RS-3 RS-3 RS-3 RS-3 RS-3 RS-3 RS-3 RS-3 RS-3 RS-3 RS-3 RS-3 RS-3 RS-3 RS-3 RS-3 RS-3 RS-3 RS-3 RS-3 RS-3 RS-3 RS-3 RS-3 RS-3 RS-3 RS-3 RS-3 RS-3 RS-3 RS-3 RS-3 RS-3 RS-3 RS-3 RS-3 RS-3 RS-3 RS-3 RS-3 RS-3 RS-3 RS-3 RS-3 RS-3 RS-3 RS-3 RS-3 RS-3 RS-3 RS-3 RS-3 RS-3 RS-3 RS-3 RS-3 RS-3 RS-3 RS-3 RS-3 RS-3 RS-3 RS-3 RS-3 RS-3 RS-3 RS-3 RS-3 RS-3 RS-3 RS-3 RS-3 RS-3 RS-3 RS-3 RS-3 RS-3 RS-3 RS-3 RS-3 RS-3 RS-3 RS-3 RS-3 RS-3 RS-3 RS-3 RS-3 RS-3 RS-3 RS-3 RS-3 RS-3 RS-3 RS-3 RS-3 RS-3 RS-3 RS-3 RS-3 RS-3 RS-3 RS-3 RS-3 RS-3 RS-3 RS-3 RS-3 RS-3 RS-3 RS-3 RS-3 RS-3 RS-3 RS-3 RS-3 RS-3 RS-3 RS-3 RS-3 RS-3 RS-3 RS-3 RS-3 RS-3 RS-3 RS-3 RS-3 RS-3 RS-3 RS-3 RS-3 | 20 WOODLAWN 20 WASHINGTON PARK 20 ENGLEWOOD 20 ENGLEWOOD 20 ENGLEWOOD 20 ENGLEWOOD 20 ENGLEWOOD 20 WASHINGTON PARK 20 WASHINGTON PARK 20 ENGLEWOOD 20 WOODLAWN 20 WOODLAWN 20 WOODLAWN 20 WOODLAWN 20 POOLOWING 20 ENGLEWOOD 20 NEW CITY | Unverified | | - |
| 20-22-204-004-0000 20-15-117-009-0000 20-16-116-042-0000 20-16-100-026-0000 20-16-120-008-0000 20-16-120-008-0000 20-16-120-008-0000 20-16-120-011-0000 20-16-121-0010 20-16-102-017-0000 20-16-102-017-0000 20-16-102-017-0000 20-16-400-035-0000 20-16-418-007-0000 20-16-418-007-0000 20-16-418-007-0000 20-15-413-019-0000 20-15-413-019-0000 20-15-421-031-0000 20-16-400-019-0000 20-08-124-001-0000 20-08-124-001-0000 20-08-124-001-0000 20-08-121-046-0000 20-08-131-008-0000 20-08-131-008-0000 20-08-131-008-0000 20-08-131-0010000 20-08-131-0010000 20-08-131-0010000 20-08-131-0010000 20-08-131-0010000 20-08-131-0010000 20-08-131-0010000 20-08-131-0010000 20-08-131-0010000 20-08-131-0010000 20-08-131-0010000 20-08-131-0010000 | 615 E 63RD ST 5743 S PRAIRIE AVE 5800 S PRINCETON AVE 5831 S HALSTED ST 5839 S HALSTED ST 5529 S STEWART AVE 6125 S STEWART AVE 5756 S PERRY AVE 5814 S CALUMET AVE 5924 S PRINCETON AVE 5922 S PRINCETON AVE 5924 S PRINCETON AVE 341 W 59TH PL 6139 S PRINCETON AVE 326 W 60TH PL 6110 S LANGLEY AVE 626 E 63RD ST 330 W 59TH PL 5010 S ASHLAND AVE 5049 S ASHLAND BALSTED ST 4952 S LOOMIS BILD 4757 S THROOP ST 1222 W 52ND ST 5221 S ABERDEEN ST | Owned by City | | B3-3 RM-5 RS-3 C1-2 M1-2 RS-3 RS-3 RM-1 RM-5 RS-3 RS-3 RS-3 RS-3 RS-3 RS-3 RS-3 RS-3 | 20 WOODLAWN 20 WASHINGTON PARK 20 ENGLEWOOD 20 WOODLAWN 20 ENGLEWOOD 20 NEW CITY | Unverified | | - |
| 20-22-204-004-0000 20-15-117-009-0000 20-16-1107-009-0000 20-16-100-026-0000 20-16-120-008-0000 20-16-120-008-0000 20-16-120-008-0000 20-16-219-043-0000 20-16-219-043-0000 20-16-219-043-0000 20-16-400-035-0000 20-16-400-035-0000 20-16-403-004-0000 20-16-433-004-0000 20-16-433-004-0000 20-16-433-004-0000 20-15-431-019-0000 20-15-421-031-0000 20-15-421-031-0000 20-15-421-031-0000 20-08-124-001-0000 20-08-124-001-0000 20-08-124-001-0000 20-08-124-001-0000 20-08-124-001-0000 20-08-124-001-0000 20-08-110-08-105-08-105-0000 20-08-110-08-105-0000 20-08-110-0000 20-08-110-00000 20-08-110-00000 20-08-110-0000000 20-08-110-009-0000 20-08-110-009-0000 20-08-110-009-0000 20-08-110-009-0000 20-08-110-009-0000 20-08-110-009-0000 20-08-110-009-0000 20-08-110-009-0000 20-08-110-002-0000 | 615 E 63RD ST 5743 S PRAIRIE AVE 5800 S PRINCETON AVE 5631 S HALSTED ST 5839 S HALSTED ST 5839 S HALSTED ST 5839 S FLAWART AVE 6125 S STEWART AVE 6125 S STEWART AVE 6125 S STEWART AVE 5756 S PERRY AVE 8814 S CALUMET AVE 5634 S LOWE AVE 5932 S PRINCETON AVE 341 W S9TH P L 6159 S PRINCETON AVE 3945 S PRINCETON AVE 3945 S PRINCETON AVE 5945 S PRINCETON AVE 632 E 63RD ST 330 W 59TH P L 6110 S LANGLEY AVE 652 E 63RD ST 330 W 59TH P L 5001 S ASHLAND AVE 5049 S ASHLAND AVE 5131 W 515T ST 4951 S HALSTED ST 4952 S LOOMIS BLVD 4757 S THROOP ST 1222 W 52ND ST 5221 S ABERDEEN ST 5221 S ABERDEEN ST 5221 S ABERDEEN ST 5325 S S MAY ST | Owned by City | | B3-3 RM-5 RS-3 C1-2 M1-2 RS-3 RS-3 RS-3 RS-3 RS-3 RS-3 RS-3 RS-3 RS-3 RS-3 RS-3 RS-3 RS-3 RS-3 RS-3 RS-3 RS-3 RS-3 RS-3 RS-3 RS-3 RS-3 RS-3 RS-3 RS-3 RS-3 RS-3 RS-3 RS-3 RS-3 RS-3 RS-3 RS-3 RS-3 RS-3 RS-3 RS-3 RS-3 RS-3 RS-3 RS-3 RS-3 RS-3 RS-3 RS-3 RS-3 RS-3 RS-3 RS-3 RS-3 RS-3 RS-3 RS-3 RS-3 RS-3 RS-3 RS-3 RS-3 RS-3 RS-3 RS-3 RS-3 RS-3 RS-3 RS-3 RS-3 RS-3 RS-3 RS-3 RS-3 RS-3 RS-3 RS-3 RS-3 RS-3 RS-3 RS-3 RS-3 RS-3 RS-3 RS-3 RS-3 RS-3 RS-3 RS-3 RS-3 RS-3 RS-3 RS-3 RS-3 RS-3 RS-3 RS-3 RS-3 RS-3 RS-3 RS-3 RS-3 RS-3 RS-3 RS-3 RS-3 RS-3 RS-3 RS-3 RS-3 RS-3 RS-3 RS-3 RS-3 RS-3 RS-3 RS-3 RS-3 RS-3 RS-3 RS-3 RS-3 RS-3 RS-3 RS-3 RS-3 RS-3 RS-3 RS-3 RS-3 RS-3 RS-3 RS-3 RS-3 RS-3 RS-3 RS-3 RS-3 RS-3 RS-3 RS-3 RS-3 RS-3 RS-3 RS-3 RS-3 RS-3 RS-3 RS-3 RS-3 RS-3 RS-3 RS-3 RS-3 RS-3 RS-3 RS-3 RS-3 RS-3 RS-3 RS-3 RS-3 RS-3 RS-3 RS-3 RS-3 RS-3 RS-3 RS-3 RS-3 RS-3 RS-3 RS-3 RS-3 RS-3 RS-3 RS-3 RS-3 RS-3 RS-3 RS-3 RS-3 RS-3 RS-3 RS-3 RS-3 RS-3 RS-3 RS-3 RS-3 RS-3 RS-3 RS-3 RS-3 RS-3 RS-3 RS-3 RS-3 RS-3 RS-3 RS-3 RS-3 RS-3 RS-3 RS-3 RS-3 RS-3 RS-3 RS-3 RS-3 RS-3 RS-3 RS-3 RS-3 RS-3 RS-3 RS-3 RS-3 RS-3 RS-3 RS-3 RS-3 RS-3 RS-3 RS-3 RS-3 RS-3 RS-3 RS-3 RS-3 RS-3 RS-3 RS-3 RS-3 RS-3 RS-3 RS-3 RS-3 RS-3 RS-3 RS-3 RS-3 RS-3 RS-3 RS-3 RS-3 RS-3 RS-3 RS-3 RS-3 RS-3 RS-3 RS-3 RS-3 RS-3 RS-3 RS-3 RS-3 RS-3 RS-3 RS-3 RS-3 RS-3 RS-3 RS-3 RS-3 RS-3 RS-3 RS-3 RS-3 RS-3 RS-3 RS-3 RS-3 RS-3 RS-3 RS-3 RS-3 RS-3 RS-3 RS-3 RS-3 RS-3 RS-3 RS-3 RS-3 RS-3 RS-3 RS-3 RS-3 RS-3 RS-3 RS-3 RS-3 RS-3 RS-3 RS-3 RS-3 RS-3 RS-3 RS-3 RS-3 RS-3 RS-3 RS-3 RS-3 RS-3 RS-3 RS-3 RS-3 RS-3 RS-3 RS-3 RS-3 RS-3 RS-3 RS-3 RS-3 RS-3 RS-3 RS-3 RS-3 RS-3 RS-3 RS-3 RS-3 RS-3 RS-3 RS-3 RS-3 RS-3 RS-3 RS-3 RS-3 RS-3 RS-3 RS-3 RS-3 RS-3 RS-3 | 20 WOODLAWN 20 WASHINGTON PARK 20 ENGLEWOOD 20 ENGLEWOOD 20 ENGLEWOOD 20 ENGLEWOOD 20 ENGLEWOOD 20 WASHINGTON PARK 20 WASHINGTON PARK 20 ENGLEWOOD 20 WOODLAWN 20 WOODLAWN 20 WOODLAWN 20 WOODLAWN 20 NEW CITY | Unverified | | - |
| 20-22-204-004-0000 20-15-117-009-0000 20-16-110-0026-0000 20-16-100-026-0000 20-16-120-008-0000 20-16-120-008-0000 20-16-120-008-0000 20-16-415-012-0000 20-16-415-012-0000 20-16-129-043-0000 20-16-129-043-0000 20-16-129-077-0000 20-16-407-005-0000 20-16-418-007-0000 20-16-418-007-0000 20-16-418-007-0000 20-16-418-007-0000 20-16-418-007-0000 20-16-418-007-0000 20-16-418-007-0000 20-16-418-007-0000 20-16-418-007-0000 20-16-418-001-0000 20-16-418-001-0000 20-16-418-001-0000 20-16-418-001-0000 20-11-008-0000 20-11-008-0000 20-08-112-046-0000 20-08-110-099-0000 20-08-411-0021-0000 20-08-411-0021-0000 20-08-411-0021-0000 20-08-411-0021-0000 20-08-411-0021-0000 20-08-411-0021-0000 20-08-411-0021-0000 20-08-411-0021-0000 20-08-411-0021-0000 20-08-411-0021-0000 20-18-308-015-0000 | 615 E 63RD ST 5743 S PRAIRIE AVE 5800 S PRINCETON AVE 5831 S HALSTED ST 5839 S HALSTED ST 5529 S STEWART AVE 6125 S STEWART AVE 5756 S PERRY AVE 5814 S CALUMET AVE 5824 S LOWE AVE 5922 S PRINCETON AVE 5934 I LOWE AVE 5922 S PRINCETON AVE 341 W 59TH PL 6139 S PRINCETON AVE 326 W 60TH PL 6110 S LANGLEY AVE 625 E 58RD ST 330 W 59TH PL 5001 S ASHLAND AVE 5049 S ASHLAND AVE 5049 S ASHLAND AVE 5049 S ASHLAND AVE 5151 W 515T ST 4951 S HALSTED ST 4951 S THROOP ST 1222 W 52ND ST 5221 S ABERDEEN ST 5222 S SANGAMON ST 5355 S AMAY ST 6038 S INDIANA AVE | Owned by City | | B3-3 RM-5 RS-3 C1-2 M1-2 RS-3 RS-3 RS-3 RS-3 RS-3 RS-3 RS-3 RS-3 RS-3 RS-3 RS-3 RS-3 RS-3 RS-3 RS-3 RS-3 RS-3 RS-3 RS-3 RS-3 RS-3 RS-3 RS-3 RS-3 RS-3 RS-3 RS-3 RS-3 RS-3 RS-3 RS-3 RS-3 RS-3 RS-3 RS-3 RS-3 RS-3 RS-3 RS-3 RS-3 RS-3 RS-3 RS-3 RS-3 RS-3 RS-3 RS-3 RS-3 RS-3 RS-3 RS-3 RS-3 RS-3 RS-3 RS-3 RS-3 RS-3 RS-3 RS-3 RS-3 RS-3 RS-3 RS-3 RS-3 RS-3 RS-3 RS-3 RS-3 RS-3 RS-3 RS-3 RS-3 RS-3 RS-3 RS-3 RS-3 RS-3 RS-3 RS-3 RS-3 RS-3 RS-3 RS-3 RS-3 RS-3 RS-3 RS-3 RS-3 RS-3 RS-3 RS-3 RS-3 RS-3 RS-3 RS-3 RS-3 RS-3 RS-3 RS-3 RS-3 RS-3 RS-3 RS-3 RS-3 RS-3 RS-3 RS-3 RS-3 RS-3 RS-3 RS-3 RS-3 RS-3 RS-3 RS-3 RS-3 RS-3 RS-3 RS-3 RS-3 RS-3 RS-3 RS-3 RS-3 RS-3 RS-3 RS-3 RS-3 RS-3 RS-3 RS-3 RS-3 RS-3 RS-3 RS-3 RS-3 RS-3 RS-3 RS-3 RS-3 RS-3 RS-3 RS-3 RS-3 RS-3 RS-3 RS-3 RS-3 RS-3 RS-3 RS-3 RS-3 RS-3 RS-3 RS-3 RS-3 RS-3 RS-3 RS-3 RS-3 RS-3 RS-3 RS-3 RS-3 RS-3 RS-3 RS-3 RS-3 RS-3 RS-3 RS-3 RS-3 RS-3 RS-3 RS-3 RS-3 RS-3 RS-3 RS-3 RS-3 RS-3 RS-3 RS-3 RS-3 RS-3 RS-3 RS-3 RS-3 RS-3 RS-3 RS-3 RS-3 RS-3 RS-3 RS-3 RS-3 RS-3 RS-3 RS-3 RS-3 RS-3 RS-3 RS-3 RS-3 RS-3 RS-3 RS-3 RS-3 RS-3 RS-3 RS-3 RS-3 RS-3 RS-3 RS-3 RS-3 RS-3 RS-3 RS-3 RS-3 RS-3 RS-3 RS-3 RS-3 RS-3 RS-3 RS-3 RS-3 RS-3 RS-3 RS-3 RS-3 RS-3 RS-3 RS-3 RS-3 RS-3 RS-3 RS-3 RS-3 RS-3 RS-3 RS-3 RS-3 RS-3 RS-3 RS-3 RS-3 RS-3 RS-3 RS-3 RS-3 RS-3 RS-3 RS-3 RS-3 RS-3 RS-3 RS-3 RS-3 RS-3 RS-3 RS-3 RS-3 RS-3 RS-3 RS-3 RS-3 RS-3 RS-3 RS-3 RS-3 RS-3 RS-3 RS-3 RS-3 RS-3 RS-3 RS-3 RS-3 RS-3 RS-3 RS-3 RS-3 RS-3 RS-3 RS-3 RS-3 RS-3 RS-3 RS-3 RS-3 RS-3 RS-3 RS-3 RS-3 RS-3 RS-3 RS-3 RS-3 RS-3 RS-3 RS-3 RS-3 RS-3 RS-3 RS-3 RS-3 RS-3 RS-3 RS-3 RS-3 RS-3 RS-3 RS-3 RS-3 RS-3 RS-3 RS-3 RS-3 RS-3 RS-3 RS-3 RS-3 RS-3 RS-3 RS-3 RS-3 RS-3 RS-3 RS-3 RS-3 RS-3 RS-3 RS-3 RS-3 | 20 WOODLAWN 20 WASHINSTON PARK 20 ENGLEWOOD 20 ENGLEWOOD 20 ENGLEWOOD 20 ENGLEWOOD 20 ENGLEWOOD 20 ENGLEWOOD 20 WASHINGTON PARK 20 WASHINGTON PARK 20 ENGLEWOOD 20 WOODLAWN 20 WOODLAWN 20 WOODLAWN 20 WOODLAWN 20 ENGLEWOOD 20 NEW CITY | Unverified | | - |
| 20-22-204-004-0000 20-15-117-009-0000 20-16-117-009-0000 20-16-100-026-0000 20-16-100-026-0000 20-16-120-008-0000 20-16-120-008-0000 20-16-415-012-0000 20-16-415-012-0000 20-16-415-012-0000 20-16-400-035-0000 20-16-400-035-0000 20-16-418-007-0000 20-16-418-007-0000 20-16-418-007-0000 20-16-418-007-0000 20-15-413-019-0000 20-15-421-031-0000 20-15-421-031-0000 20-08-124-001-0000 20-08-124-001-0000 20-08-124-001-0000 20-08-121-046-0000 20-08-131-040000 20-08-131-0000 20-08-131-0000 20-08-131-0000 20-08-131-0000 20-08-131-0000 20-08-131-0000 20-08-131-0000 20-08-141-0010000 20-08-141-0010000 20-08-141-0010000 20-08-141-0010000 20-08-141-0010000 20-08-141-0010000 20-08-141-00100000 20-08-141-00100000 20-08-141-001000000 20-08-141-0011-00000 20-08-141-0011-0000000 20-08-141-0011-00000 | 615 E 63RD ST 5743 S PRAIRIE AVE 5800 S PRINCETON AVE 5631 S HALSTED ST 5839 S HALSTED ST 5839 S HALSTED ST 5529 S STEWART AVE 6125 S STEWART AVE 5756 S PERRY AVE 5814 S CALUMET AVE 5814 S CALUMET AVE 5834 S LOWE AVE 5922 S PRINCETON AVE 341 W 59TH PL 6159 S PRINCETON AVE 346 W 60TH PL 6110 S LANGLEY AVE 652 E 63RD ST 330 W 59TH PL 5001 S ASHLAND AVE 5049 S ASHLAND AVE 5049 S ASHLAND AVE 51514 W 515T ST 4951 S HALSTED ST 4951 S HALSTED ST 4952 S LOOMIS BLVD 4757 S THROOP ST 1222 W 52ND ST 5221 S ABERDEEN ST 5202 S SANGAMON ST 5355 S MAY ST 6038 S INDIANA AVE 831 W 53RD PL | Owned by City | | B3-3 RM-5 RS-3 C1-2 M1-2 RS-3 RS-3 RS-3 RS-3 RS-3 RS-3 RS-3 RS-3 RS-3 RS-3 RS-3 RS-3 RS-3 RS-3 RS-3 RS-3 RS-3 RS-3 RS-3 RS-3 RS-3 RS-3 RS-3 RS-3 RS-3 RS-3 RS-3 RS-3 RS-3 RS-3 RS-3 RS-3 RS-3 RS-3 RS-3 RS-3 RS-3 RS-3 RS-3 RS-3 RS-3 RS-3 RS-3 RS-3 RS-3 RS-3 RS-3 RS-3 RS-3 RS-3 RS-3 RS-3 RS-3 RS-3 RS-3 RS-3 RS-3 RS-3 RS-3 RS-3 RS-3 RS-3 RS-3 RS-3 RS-3 RS-3 RS-3 RS-3 RS-3 RS-3 RS-3 RS-3 RS-3 RS-3 RS-3 RS-3 RS-3 RS-3 RS-3 RS-3 RS-3 RS-3 RS-3 RS-3 RS-3 RS-3 RS-3 RS-3 RS-3 RS-3 RS-3 RS-3 RS-3 RS-3 RS-3 RS-3 RS-3 RS-3 RS-3 RS-3 RS-3 RS-3 RS-3 RS-3 RS-3 RS-3 RS-3 RS-3 RS-3 RS-3 RS-3 RS-3 RS-3 RS-3 RS-3 RS-3 RS-3 RS-3 RS-3 RS-3 RS-3 RS-3 RS-3 RS-3 RS-3 RS-3 RS-3 RS-3 RS-3 RS-3 RS-3 RS-3 RS-3 RS-3 RS-3 RS-3 RS-3 RS-3 RS-3 RS-3 RS-3 RS-3 RS-3 RS-3 RS-3 RS-3 RS-3 RS-3 RS-3 RS-3 RS-3 RS-3 RS-3 RS-3 RS-3 RS-3 RS-3 RS-3 RS-3 RS-3 RS-3 RS-3 RS-3 RS-3 RS-3 RS-3 RS-3 RS-3 RS-3 RS-3 RS-3 RS-3 RS-3 RS-3 RS-3 RS-3 RS-3 RS-3 RS-3 RS-3 RS-3 RS-3 RS-3 RS-3 RS-3 RS-3 RS-3 RS-3 RS-3 RS-3 RS-3 RS-3 RS-3 RS-3 RS-3 RS-3 RS-3 RS-3 RS-3 RS-3 RS-3 RS-3 RS-3 RS-3 RS-3 RS-3 RS-3 RS-3 RS-3 RS-3 RS-3 RS-3 RS-3 RS-3 RS-3 RS-3 RS-3 RS-3 RS-3 RS-3 RS-3 RS-3 RS-3 RS-3 RS-3 RS-3 RS-3 RS-3 RS-3 RS-3 RS-3 RS-3 RS-3 RS-3 RS-3 RS-3 RS-3 RS-3 RS-3 RS-3 RS-3 RS-3 RS-3 RS-3 RS-3 RS-3 RS-3 RS-3 RS-3 RS-3 RS-3 RS-3 RS-3 RS-3 RS-3 RS-3 RS-3 RS-3 RS-3 RS-3 RS-3 RS-3 RS-3 RS-3 RS-3 RS-3 RS-3 RS-3 RS-3 RS-3 RS-3 RS-3 RS-3 RS-3 RS-3 RS-3 RS-3 RS-3 RS-3 RS-3 RS-3 RS-3 RS-3 RS-3 RS-3 RS-3 RS-3 RS-3 RS-3 RS-3 RS-3 RS-3 RS-3 RS-3 RS-3 RS-3 RS-3 RS-3 RS-3 RS-3 RS-3 RS-3 RS-3 RS-3 RS-3 RS-3 RS-3 RS-3 RS-3 RS-3 RS-3 RS-3 RS-3 RS-3 RS-3 RS-3 RS-3 RS-3 RS-3 RS-3 RS-3 RS-3 RS-3 RS-3 RS-3 RS-3 RS-3 RS-3 RS-3 RS-3 RS-3 RS-3 RS-3 RS-3 RS-3 RS-3 | 20 WOODLAWN 20 WASHINGTON PARK 20 ENGLEWOOD 20 ENGLEWOOD 20 ENGLEWOOD 20 ENGLEWOOD 20 ENGLEWOOD 20 ENGLEWOOD 20 WASHINGTON PARK 20 ENGLEWOOD 20 NEW CITY | Unverified | | - |
| 20-22-204-004-0000 20-15-117-009-0000 20-16-1107-009-0000 20-16-100-026-0000 20-16-120-008-0000 20-16-120-008-0000 20-16-120-008-0000 20-16-219-043-0000 20-16-219-043-0000 20-16-219-043-0000 20-16-400-035-0000 20-16-400-035-0000 20-16-403-000-0000 20-16-403-004-0000 20-16-433-004-0000 20-16-433-004-0000 20-15-431-019-0000 20-15-421-031-0000 20-15-421-031-0000 20-15-421-031-0000 20-08-124-001-0000 20-08-124-001-0000 20-08-124-001-0000 20-08-124-001-0000 20-08-124-001-0000 20-08-121-064-0000 20-08-121-062-0000 20-08-110-003-0000 20-08-110-003-0000 20-08-110-003-0000 20-08-110-003-0000 20-08-110-003-0000 20-08-110-003-0000 20-08-110-003-0000 20-08-110-003-0000 20-08-110-003-0000 20-08-110-003-0000 20-08-110-003-0000 20-08-110-0000 20-08-110-0000 20-08-110-0000 | 615 E 63RD ST 5743 S PRAIRIE AVE 5800 S PRINCETON AVE 5631 S HALSTED ST 5839 S HALSTED ST 5839 S HALSTED ST 5839 S FLAWART AVE 6125 S STEWART AVE 6125 S STEWART AVE 5756 S PERRY AVE 5844 S ALUMET AVE 5634 S LOWE AVE 5922 S PRINCETON AVE 341 W 59TH PL 6159 S PRINCETON AVE 3945 S PRINCETON AVE 326 W 60TH PL 6110 S LANGLEY AVE 652 E 63RD ST 330 W 59TH PL 5001 S ASHLAND AVE 5049 S ASHLAND AVE 5151 W 515T ST 4951 S HALSTED ST 4952 S LOOMIS BLVD 4757 S THROOP ST 1222 W 52ND ST 5221 S ABERDEEN ST 5221 S ABERDEEN ST 5222 S ABRAGMON ST 5355 S MAY ST 6038 S INDIANA AVE 831 W 53RD PL 4801 S MORGAN ST | Owned by City | | B3-3 RM-5 RS-3 C1-2 M1-2 RS-3 RS-3 RS-3 RS-3 RS-3 RS-3 RS-3 RS-3 RS-3 RS-3 RS-3 RS-3 RS-3 RS-3 RS-3 RS-3 RS-3 RS-3 RS-3 RS-3 RS-3 RS-3 RS-3 RS-3 RS-3 RS-3 RS-3 RS-3 RS-3 RS-3 RS-3 RS-3 RS-3 RS-3 RS-3 RS-3 RS-3 RS-3 RS-3 RS-3 RS-3 RS-3 RS-3 RS-3 RS-3 RS-3 RS-3 RS-3 RS-3 RS-3 RS-3 RS-3 RS-3 RS-3 RS-3 RS-3 RS-3 RS-3 RS-3 RS-3 RS-3 RS-3 RS-3 RS-3 RS-3 RS-3 RS-3 RS-3 RS-3 RS-3 RS-3 RS-3 RS-3 RS-3 RS-3 RS-3 RS-3 RS-3 RS-3 RS-3 RS-3 RS-3 RS-3 RS-3 RS-3 RS-3 RS-3 RS-3 RS-3 RS-3 RS-3 RS-3 RS-3 RS-3 RS-3 RS-3 RS-3 RS-3 RS-3 RS-3 RS-3 RS-3 RS-3 RS-3 RS-3 RS-3 RS-3 RS-3 RS-3 RS-3 RS-3 RS-3 RS-3 RS-3 RS-3 RS-3 RS-3 RS-3 RS-3 RS-3 RS-3 RS-3 RS-3 RS-3 RS-3 RS-3 RS-3 RS-3 RS-3 RS-3 RS-3 RS-3 RS-3 RS-3 RS-3 RS-3 RS-3 RS-3 RS-3 RS-3 RS-3 RS-3 RS-3 RS-3 RS-3 RS-3 RS-3 RS-3 RS-3 RS-3 RS-3 RS-3 RS-3 RS-3 RS-3 RS-3 RS-3 RS-3 RS-3 RS-3 RS-3 RS-3 RS-3 RS-3 RS-3 RS-3 RS-3 RS-3 RS-3 RS-3 RS-3 RS-3 RS-3 RS-3 RS-3 RS-3 RS-3 RS-3 RS-3 RS-3 RS-3 RS-3 RS-3 RS-3 RS-3 RS-3 RS-3 RS-3 RS-3 RS-3 RS-3 RS-3 RS-3 RS-3 RS-3 RS-3 RS-3 RS-3 RS-3 RS-3 RS-3 RS-3 RS-3 RS-3 RS-3 RS-3 RS-3 RS-3 RS-3 RS-3 RS-3 RS-3 RS-3 RS-3 RS-3 RS-3 RS-3 RS-3 RS-3 RS-3 RS-3 RS-3 RS-3 RS-3 RS-3 RS-3 RS-3 RS-3 RS-3 RS-3 RS-3 RS-3 RS-3 RS-3 RS-3 RS-3 RS-3 RS-3 RS-3 RS-3 RS-3 RS-3 RS-3 RS-3 RS-3 RS-3 RS-3 RS-3 RS-3 RS-3 RS-3 RS-3 RS-3 RS-3 RS-3 RS-3 RS-3 RS-3 RS-3 RS-3 RS-3 RS-3 RS-3 RS-3 RS-3 RS-3 RS-3 RS-3 RS-3 RS-3 RS-3 RS-3 RS-3 RS-3 RS-3 RS-3 RS-3 RS-3 RS-3 RS-3 RS-3 RS-3 RS-3 RS-3 RS-3 RS-3 RS-3 RS-3 RS-3 RS-3 RS-3 RS-3 RS-3 RS-3 RS-3 RS-3 RS-3 RS-3 RS-3 RS-3 RS-3 RS-3 RS-3 RS-3 RS-3 RS-3 RS-3 RS-3 RS-3 RS-3 RS-3 RS-3 RS-3 RS-3 RS-3 RS-3 RS-3 RS-3 RS-3 RS-3 RS-3 RS-3 RS-3 RS-3 RS-3 RS-3 RS-3 RS-3 RS-3 RS-3 RS-3 RS-3 RS-3 RS-3 RS-3 RS-3 | 20 WOODLAWN 20 WASHINGTON PARK 20 ENGLEWOOD 20 ENGLEWOOD 20 ENGLEWOOD 20 ENGLEWOOD 20 ENGLEWOOD 20 ENGLEWOOD 20 WASHINGTON PARK 20 WASHINGTON PARK 20 ENGLEWOOD 20 WOODLAWN 20 WOODLAWN 20 WOODLAWN 20 WOODLAWN 20 NEW CITY | Unverified | | - |
| 20-22-204-004-0000 20-15-117-009-0000 20-16-110-0026-0000 20-16-100-026-0000 20-16-120-008-0000 20-16-120-008-0000 20-16-120-008-0000 20-16-415-012-0000 20-16-415-012-0000 20-16-129-043-0000 20-16-129-043-0000 20-16-129-077-0000 20-16-407-005-0000 20-16-418-007-0000 20-16-418-007-0000 20-16-418-007-0000 20-16-418-007-0000 20-16-418-007-0000 20-16-418-007-0000 20-16-418-007-0000 20-16-418-007-0000 20-16-418-007-0000 20-16-418-001-0000 20-16-418-001-0000 20-16-418-001-0000 20-16-418-001-0000 20-16-418-001-0000 20-111-008-0000 20-08-125-041-0000 20-08-126-041-0000 20-08-112-046-0000 20-08-418-021-0000 20-08-418-021-0000 20-08-418-021-0000 20-08-418-021-0000 20-08-418-021-0000 20-08-418-021-0000 20-08-418-021-0000 20-08-418-021-0000 20-08-418-021-0000 20-08-418-021-0000 20-08-418-031-0000 20-08-418-031-0000 20-08-418-031-0000 20-08-418-031-0000 20-08-418-031-0000 | 615 E 63RD ST 5743 S PRAIRIE AVE 5800 S PRINCETON AVE 5831 S HALSTED ST 5839 S HALSTED ST 5529 S STEWART AVE 6125 S STEWART AVE 5756 S PERRY AVE 5814 S CALUMET AVE 5814 S CALUMET AVE 5922 S PRINCETON AVE 5941 W 59TH PL 6139 S PRINCETON AVE 326 W 60TH PL 6130 S LANGLEY AVE 636 S INDICATOR ST 330 W 59TH PL 5010 S ASHLAND AVE 5915 S PRINCETON AVE 5945 S PRINCETON AVE 5946 S PRINCETON AVE 5946 S PRINCETON AVE 5946 S PRINCETON AVE 5946 S PRINCETON AVE 5951 S PRINCETON AVE 5951 S PRINCETON AVE 5952 S S S S S ANGAMON ST 5955 S ANGAMON ST 5955 S MAY ST 6038 S INDIANA AVE 831 W 53RD PL 8401 S MORGAN ST 5938 S HALSTED ST | Owned by City | | B3-3 RM-5 RS-3 C1-2 M1-2 RS-3 RS-3 RS-3 RS-3 RS-3 RS-3 RS-3 RS-3 RS-3 RS-3 RS-3 RS-3 RS-3 RS-3 RS-3 RS-3 RS-3 RS-3 RS-3 RS-3 RS-3 RS-3 RS-3 RS-3 RS-3 RS-3 RS-3 RS-3 RS-3 RS-3 RS-3 RS-3 RS-3 RS-3 RS-3 RS-3 RS-3 RS-3 RS-3 RS-3 RS-3 RS-3 RS-3 RS-3 RS-3 RS-3 RS-3 RS-3 RS-3 RS-3 RS-3 RS-3 RS-3 RS-3 RS-3 RS-3 RS-3 RS-3 RS-3 RS-3 RS-3 RS-3 RS-3 RS-3 RS-3 RS-3 RS-3 RS-3 RS-3 RS-3 RS-3 RS-3 RS-3 RS-3 RS-3 RS-3 RS-3 RS-3 RS-3 RS-3 RS-3 RS-3 RS-3 RS-3 RS-3 RS-3 RS-3 RS-3 RS-3 RS-3 RS-3 RS-3 RS-3 RS-3 RS-3 RS-3 RS-3 RS-3 RS-3 RS-3 RS-3 RS-3 RS-3 RS-3 RS-3 RS-3 RS-3 RS-3 RS-3 RS-3 RS-3 RS-3 RS-3 RS-3 RS-3 RS-3 RS-3 RS-3 RS-3 RS-3 RS-3 RS-3 RS-3 RS-3 RS-3 RS-3 RS-3 RS-3 RS-3 RS-3 RS-3 RS-3 RS-3 RS-3 RS-3 RS-3 RS-3 RS-3 RS-3 RS-3 RS-3 RS-3 RS-3 RS-3 RS-3 RS-3 RS-3 RS-3 RS-3 RS-3 RS-3 RS-3 RS-3 RS-3 RS-3 RS-3 RS-3 RS-3 RS-3 RS-3 RS-3 RS-3 RS-3 RS-3 RS-3 RS-3 RS-3 RS-3 RS-3 RS-3 RS-3 RS-3 RS-3 RS-3 RS-3 RS-3 RS-3 RS-3 RS-3 RS-3 RS-3 RS-3 RS-3 RS-3 RS-3 RS-3 RS-3 RS-3 RS-3 RS-3 RS-3 RS-3 RS-3 RS-3 RS-3 RS-3 RS-3 RS-3 RS-3 RS-3 RS-3 RS-3 RS-3 RS-3 RS-3 RS-3 RS-3 RS-3 RS-3 RS-3 RS-3 RS-3 RS-3 RS-3 RS-3 RS-3 RS-3 RS-3 RS-3 RS-3 RS-3 RS-3 RS-3 RS-3 RS-3 RS-3 RS-3 RS-3 RS-3 RS-3 RS-3 RS-3 RS-3 RS-3 RS-3 RS-3 RS-3 RS-3 RS-3 RS-3 RS-3 RS-3 RS-3 RS-3 RS-3 RS-3 RS-3 RS-3 RS-3 RS-3 RS-3 RS-3 RS-3 RS-3 RS-3 RS-3 RS-3 RS-3 RS-3 RS-3 RS-3 RS-3 RS-3 RS-3 RS-3 RS-3 RS-3 RS-3 RS-3 RS-3 RS-3 RS-3 RS-3 RS-3 RS-3 RS-3 RS-3 RS-3 RS-3 RS-3 RS-3 RS-3 RS-3 RS-3 RS-3 RS-3 RS-3 RS-3 RS-3 RS-3 RS-3 RS-3 RS-3 RS-3 RS-3 RS-3 RS-3 RS-3 RS-3 RS-3 RS-3 RS-3 RS-3 RS-3 RS-3 RS-3 RS-3 RS-3 RS-3 RS-3 RS-3 RS-3 RS-3 RS-3 RS-3 RS-3 RS-3 RS-3 RS-3 RS-3 RS-3 RS-3 RS-3 RS-3 RS-3 RS-3 RS-3 RS-3 RS-3 RS-3 RS-3 RS-3 RS-3 RS-3 RS-3 RS-3 | 20 WOODLAWN 20 WASHINGTON PARK 20 ENGLEWOOD 20 WASHINGTON PARK 20 WASHINGTON PARK 20 ENGLEWOOD 20 WOODLAWN 20 WOODLAWN 20 WOODLAWN 20 ENGLEWOOD 20 NEW CITY | Unverified | | - |
| 20-22-204-004-0000 20-15-117-009-0000 20-16-110-0026-0000 20-16-100-026-0000 20-16-120-008-0000 20-16-120-008-0000 20-16-120-008-0000 20-16-415-012-0000 20-16-415-012-0000 20-16-129-043-0000 20-16-129-043-0000 20-16-129-077-0000 20-16-407-005-0000 20-16-418-007-0000 20-16-418-007-0000 20-16-418-007-0000 20-16-418-007-0000 20-16-418-007-0000 20-16-418-007-0000 20-16-418-007-0000 20-16-418-007-0000 20-16-418-007-0000 20-16-418-001-0000 20-16-418-001-0000 20-16-418-001-0000 20-16-418-001-0000 20-16-418-001-0000 20-111-008-0000 20-08-125-041-0000 20-08-126-041-0000 20-08-112-046-0000 20-08-418-021-0000 20-08-418-021-0000 20-08-418-021-0000 20-08-418-021-0000 20-08-418-021-0000 20-08-418-021-0000 20-08-418-021-0000 20-08-418-021-0000 20-08-418-021-0000 20-08-418-021-0000 20-08-418-031-0000 20-08-418-031-0000 20-08-418-031-0000 20-08-418-031-0000 20-08-418-031-0000 | 615 E 63RD ST 5743 S PRAIRIE AVE 5800 S PRINCETON AVE 5631 S HALSTED ST 5839 S HALSTED ST 5839 S HALSTED ST 5839 S FLAWART AVE 6125 S STEWART AVE 6125 S STEWART AVE 5756 S PERRY AVE 5844 S ALUMET AVE 5634 S LOWE AVE 5922 S PRINCETON AVE 341 W 59TH PL 6159 S PRINCETON AVE 3945 S PRINCETON AVE 326 W 60TH PL 6110 S LANGLEY AVE 652 E 63RD ST 330 W 59TH PL 5001 S ASHLAND AVE 5049 S ASHLAND AVE 5151 W 515T ST 4951 S HALSTED ST 4952 S LOOMIS BLVD 4757 S THROOP ST 1222 W 52ND ST 5221 S ABERDEEN ST 5221 S ABERDEEN ST 5222 S ABRAGMON ST 5355 S MAY ST 6038 S INDIANA AVE 831 W 53RD PL 4801 S MORGAN ST | Owned by City | | B3-3 RM-5 RS-3 C1-2 M1-2 RS-3 RS-3 RS-3 RS-3 RS-3 RS-3 RS-3 RS-3 RS-3 RS-3 RS-3 RS-3 RS-3 RS-3 RS-3 RS-3 RS-3 RS-3 RS-3 RS-3 RS-3 RS-3 RS-3 RS-3 RS-3 RS-3 RS-3 RS-3 RS-3 RS-3 RS-3 RS-3 RS-3 RS-3 RS-3 RS-3 RS-3 RS-3 RS-3 RS-3 RS-3 RS-3 RS-3 RS-3 RS-3 RS-3 RS-3 RS-3 RS-3 RS-3 RS-3 RS-3 RS-3 RS-3 RS-3 RS-3 RS-3 RS-3 RS-3 RS-3 RS-3 RS-3 RS-3 RS-3 RS-3 RS-3 RS-3 RS-3 RS-3 RS-3 RS-3 RS-3 RS-3 RS-3 RS-3 RS-3 RS-3 RS-3 RS-3 RS-3 RS-3 RS-3 RS-3 RS-3 RS-3 RS-3 RS-3 RS-3 RS-3 RS-3 RS-3 RS-3 RS-3 RS-3 RS-3 RS-3 RS-3 RS-3 RS-3 RS-3 RS-3 RS-3 RS-3 RS-3 RS-3 RS-3 RS-3 RS-3 RS-3 RS-3 RS-3 RS-3 RS-3 RS-3 RS-3 RS-3 RS-3 RS-3 RS-3 RS-3 RS-3 RS-3 RS-3 RS-3 RS-3 RS-3 RS-3 RS-3 RS-3 RS-3 RS-3 RS-3 RS-3 RS-3 RS-3 RS-3 RS-3 RS-3 RS-3 RS-3 RS-3 RS-3 RS-3 RS-3 RS-3 RS-3 RS-3 RS-3 RS-3 RS-3 RS-3 RS-3 RS-3 RS-3 RS-3 RS-3 RS-3 RS-3 RS-3 RS-3 RS-3 RS-3 RS-3 RS-3 RS-3 RS-3 RS-3 RS-3 RS-3 RS-3 RS-3 RS-3 RS-3 RS-3 RS-3 RS-3 RS-3 RS-3 RS-3 RS-3 RS-3 RS-3 RS-3 RS-3 RS-3 RS-3 RS-3 RS-3 RS-3 RS-3 RS-3 RS-3 RS-3 RS-3 RS-3 RS-3 RS-3 RS-3 RS-3 RS-3 RS-3 RS-3 RS-3 RS-3 RS-3 RS-3 RS-3 RS-3 RS-3 RS-3 RS-3 RS-3 RS-3 RS-3 RS-3 RS-3 RS-3 RS-3 RS-3 RS-3 RS-3 RS-3 RS-3 RS-3 RS-3 RS-3 RS-3 RS-3 RS-3 RS-3 RS-3 RS-3 RS-3 RS-3 RS-3 RS-3 RS-3 RS-3 RS-3 RS-3 RS-3 RS-3 RS-3 RS-3 RS-3 RS-3 RS-3 RS-3 RS-3 RS-3 RS-3 RS-3 RS-3 RS-3 RS-3 RS-3 RS-3 RS-3 RS-3 RS-3 RS-3 RS-3 RS-3 RS-3 RS-3 RS-3 RS-3 RS-3 RS-3 RS-3 RS-3 RS-3 RS-3 RS-3 RS-3 RS-3 RS-3 RS-3 RS-3 RS-3 RS-3 RS-3 RS-3 RS-3 RS-3 RS-3 RS-3 RS-3 RS-3 RS-3 RS-3 RS-3 RS-3 RS-3 RS-3 RS-3 RS-3 RS-3 RS-3 RS-3 RS-3 RS-3 RS-3 RS-3 RS-3 RS-3 RS-3 RS-3 RS-3 RS-3 RS-3 RS-3 RS-3 RS-3 RS-3 RS-3 RS-3 RS-3 RS-3 RS-3 RS-3 RS-3 RS-3 RS-3 RS-3 RS-3 RS-3 RS-3 RS-3 RS-3 RS-3 RS-3 RS-3 RS-3 RS-3 RS-3 | 20 WOODLAWN 20 WASHINGTON PARK 20 ENGLEWOOD 20 ENGLEWOOD 20 ENGLEWOOD 20 ENGLEWOOD 20 ENGLEWOOD 20 ENGLEWOOD 20 WASHINGTON PARK 20 WASHINGTON PARK 20 ENGLEWOOD 20 WOODLAWN 20 WOODLAWN 20 WOODLAWN 20 WOODLAWN 20 NEW CITY | Unverified | | - |
| 20-22-204-004-0000 20-15-117-009-0000 20-16-117-009-0000 20-16-100-026-0000 20-16-100-026-0000 20-16-120-008-0000 20-16-120-008-0000 20-16-129-043-0000 20-16-129-043-0000 20-16-129-043-0000 20-16-102-097-0000 20-16-400-035-0000 20-16-403-004-0000 20-16-418-007-0000 20-16-418-007-0000 20-16-418-007-0000 20-15-413-019-0000 20-15-421-031-0000 20-16-400-039-0000 20-16-400-039-0000 20-16-400-039-0000 20-16-400-039-0000 20-16-400-039-0000 20-16-400-039-0000 20-16-400-039-0000 20-16-400-039-0000 20-16-400-039-0000 20-16-400-039-0000 20-16-400-039-0000 20-16-400-039-0000 20-16-400-039-0000 20-16-400-039-0000 20-16-400-039-0000 20-16-400-039-0000 20-16-400-039-0000 20-16-400-039-0000 20-16-400-039-0000 20-16-400-039-0000 20-16-400-039-0000 20-16-400-039-0000 20-16-400-039-0000 20-16-400-039-0000 20-16-400-039-0000 20-16-400-039-0000 20-16-400-039-0000 20-16-400-039-0000 20-16-400-039-0000 20-16-400-039-0000 20-16-400-039-0000 20-16-400-039-0000 20-16-400-039-0000 20-16-400-039-0000 20-16-400-039-0000 20-16-400-039-0000 20-16-400-039-0000 20-16-400-039-0000 20-16-400-039-0000 20-16-400-039-0000 20-16-400-039-0000 20-16-400-039-0000 20-16-400-039-0000 20-16-400-039-0000 20-16-400-039-0000 20-16-400-039-0000 20-16-400-039-0000 20-16-400-039-0000 20-16-400-039-0000 20-16-400-039-0000 20-16-400-039-0000 20-16-400-039-0000 20-16-400-039-0000 20-16-400-039-0000 20-16-400-039-0000 20-16-400-039-0000 20-16-400-039-0000 20-16-400-039-0000 20-16-400-039-0000 20-16-400-039-0000 20-16-400-039-0000 20-16-400-039-0000 20-16-400-039-0000 20-16-400-039-0000 20-16-400-039-0000 20-16-400-039-0000 20-16-400-039-0000 20-16-400-039-0000 20-16-400-039-0000 20-16-40000 20-16-40000 | 615 E 63RD ST 5743 S PRAIRIE AVE 5800 S PRINCETON AVE 5831 S HALSTED ST 5839 S HALSTED ST 5529 S STEWART AVE 6125 S STEWART AVE 5756 S PERRY AVE 5814 S CALUMET AVE 5814 S CALUMET AVE 5922 S PRINCETON AVE 5941 W 59TH PL 6139 S PRINCETON AVE 326 W 60TH PL 6130 S LANGLEY AVE 636 S INDICATOR ST 330 W 59TH PL 5010 S ASHLAND AVE 5915 S PRINCETON AVE 5945 S PRINCETON AVE 5946 S PRINCETON AVE 5946 S PRINCETON AVE 5946 S PRINCETON AVE 5946 S PRINCETON AVE 5951 S PRINCETON AVE 5951 S PRINCETON AVE 5952 S S S S S ANGAMON ST 5955 S ANGAMON ST 5955 S MAY ST 6038 S INDIANA AVE 831 W 53RD PL 8401 S MORGAN ST 5938 S HALSTED ST | Owned by City | | B3-3 RM-5 RS-3 C1-2 M1-2 RS-3 RS-3 RS-3 RS-3 RS-3 RS-3 RS-3 RS-3 RS-3 RS-3 RS-3 RS-3 RS-3 RS-3 RS-3 RS-3 RS-3 RS-3 RS-3 RS-3 RS-3 RS-3 RS-3 RS-3 RS-3 RS-3 RS-3 RS-3 RS-3 RS-3 RS-3 RS-3 RS-3 RS-3 RS-3 RS-3 RS-3 RS-3 RS-3 RS-3 RS-3 RS-3 RS-3 RS-3 RS-3 RS-3 RS-3 RS-3 RS-3 RS-3 RS-3 RS-3 RS-3 RS-3 RS-3 RS-3 RS-3 RS-3 RS-3 RS-3 RS-3 RS-3 RS-3 RS-3 RS-3 RS-3 RS-3 RS-3 RS-3 RS-3 RS-3 RS-3 RS-3 RS-3 RS-3 RS-3 RS-3 RS-3 RS-3 RS-3 RS-3 RS-3 RS-3 RS-3 RS-3 RS-3 RS-3 RS-3 RS-3 RS-3 RS-3 RS-3 RS-3 RS-3 RS-3 RS-3 RS-3 RS-3 RS-3 RS-3 RS-3 RS-3 RS-3 RS-3 RS-3 RS-3 RS-3 RS-3 RS-3 RS-3 RS-3 RS-3 RS-3 RS-3 RS-3 RS-3 RS-3 RS-3 RS-3 RS-3 RS-3 RS-3 RS-3 RS-3 RS-3 RS-3 RS-3 RS-3 RS-3 RS-3 RS-3 RS-3 RS-3 RS-3 RS-3 RS-3 RS-3 RS-3 RS-3 RS-3 RS-3 RS-3 RS-3 RS-3 RS-3 RS-3 RS-3 RS-3 RS-3 RS-3 RS-3 RS-3 RS-3 RS-3 RS-3 RS-3 RS-3 RS-3 RS-3 RS-3 RS-3 RS-3 RS-3 RS-3 RS-3 RS-3 RS-3 RS-3 RS-3 RS-3 RS-3 RS-3 RS-3 RS-3 RS-3 RS-3 RS-3 RS-3 RS-3 RS-3 RS-3 RS-3 RS-3 RS-3 RS-3 RS-3 RS-3 RS-3 RS-3 RS-3 RS-3 RS-3 RS-3 RS-3 RS-3 RS-3 RS-3 RS-3 RS-3 RS-3 RS-3 RS-3 RS-3 RS-3 RS-3 RS-3 RS-3 RS-3 RS-3 RS-3 RS-3 RS-3 RS-3 RS-3 RS-3 RS-3 RS-3 RS-3 RS-3 RS-3 RS-3 RS-3 RS-3 RS-3 RS-3 RS-3 RS-3 RS-3 RS-3 RS-3 RS-3 RS-3 RS-3 RS-3 RS-3 RS-3 RS-3 RS-3 RS-3 RS-3 RS-3 RS-3 RS-3 RS-3 RS-3 RS-3 RS-3 RS-3 RS-3 RS-3 RS-3 RS-3 RS-3 RS-3 RS-3 RS-3 RS-3 RS-3 RS-3 RS-3 RS-3 RS-3 RS-3 RS-3 RS-3 RS-3 RS-3 RS-3 RS-3 RS-3 RS-3 RS-3 RS-3 RS-3 RS-3 RS-3 RS-3 RS-3 RS-3 RS-3 RS-3 RS-3 RS-3 RS-3 RS-3 RS-3 RS-3 RS-3 RS-3 RS-3 RS-3 RS-3 RS-3 RS-3 RS-3 RS-3 RS-3 RS-3 RS-3 RS-3 RS-3 RS-3 RS-3 RS-3 RS-3 RS-3 RS-3 RS-3 RS-3 RS-3 RS-3 RS-3 RS-3 RS-3 RS-3 RS-3 RS-3 RS-3 RS-3 RS-3 RS-3 RS-3 RS-3 RS-3 RS-3 RS-3 RS-3 RS-3 RS-3 RS-3 RS-3 RS-3 RS-3 RS-3 RS-3 RS-3 | 20 WOODLAWN 20 WASHINGTON PARK 20 ENGLEWOOD 20 WASHINGTON PARK 20 WASHINGTON PARK 20 ENGLEWOOD 20 WOODLAWN 20 WOODLAWN 20 WOODLAWN 20 ENGLEWOOD 20 NEW CITY | Unverified | | - |
| 20-22-204-004-0000 20-15-117-009-0000 20-16-117-009-0000 20-16-100-026-0000 20-16-100-026-0000 20-16-120-008-0000 20-16-120-008-0000 20-16-129-003-0000 20-16-129-003-0000 20-16-129-003-0000 20-16-102-007-0000 20-16-102-007-0000 20-16-418-007-0000 20-16-418-007-0000 20-16-419-009-0000 20-16-419-009-0000 20-16-407-019-0000 20-16-407-019-0000 20-18-12-011-0000 20-08-124-001-0000 20-08-124-001-0000 20-08-125-041-0000 20-08-125-041-0000 20-08-125-041-0000 20-08-125-041-0000 20-08-125-041-0000 20-08-125-041-0000 20-08-125-041-0000 20-08-125-041-0000 20-08-125-041-0000 20-08-125-041-0000 20-08-125-041-0000 20-08-125-041-0000 20-08-125-041-0000 20-08-125-041-0000 20-08-125-041-0000 20-08-125-041-0000 20-08-125-041-0000 20-08-125-041-0000 20-08-125-041-0000 20-08-125-041-0000 20-08-125-041-0000 20-08-125-06-003-0000 20-08-125-06-003-0000 20-08-125-06-003-0000 20-08-125-010-0000 20-15-107-017-0000 | 615 E 63RD ST 5743 S PRAIRIE AVE 5800 S PRINCETON AVE 5831 S HALSTED ST 5839 S HALSTED ST 5529 S STEWART AVE 6125 S STEWART AVE 5756 S PERRY AVE 5814 S CALUMET AVE 594 S LOWE AVE 5922 S PRINCETON AVE 594 S PRINCETON AVE 594 S PRINCETON AVE 594 S PRINCETON AVE 595 S PRINCETON AVE 504 S PRINCETON AVE 505 S PRINCETON AVE 506 S PRINCETON AVE 506 S PRINCETON AVE 506 S PRINCETON AVE 507 S PRINCETON AVE 508 S ASHLAND AVE 508 S ASHLAND AVE 509 S ASHLAND AVE 509 S ASHLAND AVE 509 S ASHLAND AVE 5151 W 515T ST 5951 S HALSTED ST 500 S ASHLAND AVE 5154 W 515T ST 5221 S ABERDEEN ST 5222 S SANGAMON ST 5325 S SANGAMON ST 5355 S MAY ST 6038 S INDIANA AVE 331 W 53RD PL 4801 S MAGRAN ST 5338 S HALSTED ST 5340 S MAGRAN ST 5340 S MAGRAN ST 5340 S MAGRAN ST 5340 S MAGRAN ST 53540 S DR MARTIN LUTHER KING JR DR 21 E 56TH ST | Owned by City | | B3-3 RM-5 RS-3 C1-2 M1-2 RS-3 RS-3 RS-3 RM-5 RS-3 RS-3 RS-3 RS-3 RS-3 RS-3 RS-3 RS-3 | 20 WOODLAWN 20 WASHINGTON PARK 20 ENGLEWOOD 20 NEW CITY | Unverified | | - |
| 20-22-204-004-0000 20-15-117-009-0000 20-16-117-009-0000 20-16-100-026-0000 20-16-100-026-0000 20-16-120-008-0000 20-16-120-008-0000 20-16-219-043-0000 20-16-219-043-0000 20-16-219-043-0000 20-16-129-077-0000 20-16-418-007-0000 20-16-418-007-0000 20-16-418-007-0000 20-16-418-007-0000 20-16-418-007-0000 20-16-418-007-0000 20-16-418-007-0000 20-16-418-007-0000 20-16-418-007-0000 20-16-418-007-0000 20-16-400-019-0000 20-16-400-019-0000 20-08-124-001-0000 20-08-124-001-0000 20-08-125-041-0000 20-08-125-041-0000 20-08-106-042-0000 20-08-418-021-0000 20-08-418-021-0000 20-08-418-021-0000 20-08-418-021-0000 20-08-418-021-0000 20-08-418-021-0000 20-08-418-021-0000 20-08-418-021-0000 20-08-418-021-0000 20-08-418-021-0000 20-08-418-021-0000 20-08-418-021-0000 20-08-418-021-0000 20-08-418-021-0000 20-08-418-021-0000 20-08-418-021-0000 20-08-418-021-0000 20-08-418-021-0000 20-08-418-021-0000 20-08-418-021-0000 20-08-418-021-0000 20-08-418-021-0000 20-08-418-021-0000 20-08-418-021-0000 20-08-418-021-0000 20-08-418-021-0000 20-08-418-021-0000 | 615 E 63RD ST 5743 S PRAIRIE AVE 5800 S PRINCETON AVE 5831 S HALSTED ST 5839 S HALSTED ST 5529 S STEWART AVE 6125 S STEWART AVE 5756 S PERRY AVE 5814 S CALUMET AVE 5814 S CALUMET AVE 5822 S PRINCETON AVE 5922 S PRINCETON AVE 5922 S PRINCETON AVE 4019 S PRINCETON AVE 5045 S PRINCETO | Owned by City | | B3-3 RM-5 RS-3 C1-2 M1-2 RS-3 RS-3 RS-3 RS-3 RS-3 RS-3 RS-3 RS-3 | 20 WOODLAWN 20 WASHINGTON PARK 20 ENGLEWOOD 20 NEW CITY 20 NEW CIT | Unverified | | - |
| 20-22-204-004-0000 20-15-117-009-0000 20-16-110-0026-0000 20-16-100-026-0000 20-16-120-008-0000 20-16-120-008-0000 20-16-120-008-0000 20-16-219-043-0000 20-16-219-043-0000 20-16-102-097-0000 20-16-400-035-0000 20-16-402-005-0000 20-16-418-007-0000 20-16-418-007-0000 20-16-418-007-0000 20-15-413-019-0000 20-15-421-031-0000 20-15-421-031-0000 20-15-421-031-0000 20-08-124-001-0000 20-08-124-001-0000 20-08-124-001-0000 20-08-124-001-0000 20-08-121-006-0000 20-08-121-006-0000 20-08-121-006-0000 20-08-121-006-0000 20-08-410-009-0000 20-08-410-009-0000 20-08-410-009-0000 20-08-410-009-0000 20-08-410-009-0000 20-08-410-009-0000 20-08-410-0000 20-08-410-0000 20-08-410-0000 20-08-410-0000 20-08-410-0000 20-08-410-0000 20-08-410-0000 20-08-410-0000 20-08-410-0000 20-08-410-0000 20-08-410-0000 20-08-410-0000 20-08-410-0000 20-08-410-0000 20-08-410-0000 20-08-410-0000 20-08-410-0000 20-08-410-0000 20-08-410-0000 | 615 E 63RD ST 5743 S PRAIRIE AVE 5800 S PRINCETON AVE 5631 S HALSTED ST 5839 S HALSTED ST 5839 S HALSTED ST 5529 S STEWART AVE 6125 S STEWART AVE 6125 S STEWART AVE 6125 S STEWART AVE 5756 S PERRY AVE 5814 S CALUMET AVE 5834 S LOWE AVE 5922 S PRINCETON AVE 3941 W 59TH PL 6159 S PRINCETON AVE 341 W 59TH PL 6159 S PRINCETON AVE 346 W 60TH PL 6110 S LANGLEY AVE 652 E 63RD ST 330 W 59TH PL 5001 S ASHLAND AVE 5049 S ASHLAND AVE 5144 W 515T ST 4951 S HALSTED ST 4951 S HALSTED ST 5221 S ABERDEEN ST 5222 S SANGAMON ST 5355 S MAY ST 6338 S INDIANA AVE 831 W 53RD PL 4801 S MORGAN ST 5338 S HALSTED ST 5540 S DR MARTIN LUTHER KING JR DR 21 E 56TH ST 5101 S MAY ST 5101 S MARY ST 5101 S MARY ST 5101 S MARY ST 5101 S MARY ST | Owned by City | | B3-3 RM-5 RS-3 C1-2 M1-2 RS-3 RS-3 RS-3 RS-3 RS-3 RS-3 RS-3 RS-3 | 20 WOODLAWN 20 WASHINGTON PARK 20 ENGLEWOOD 20 ENGLEWOOD 20 ENGLEWOOD 20 ENGLEWOOD 20 ENGLEWOOD 20 ENGLEWOOD 20 WASHINGTON PARK 20 ENGLEWOOD 20 NEW CITY | Unverified | | - |
| 20-22-204-004-0000 20-15-117-009-0000 20-16-110-0026-0000 20-16-100-026-0000 20-16-120-008-0000 20-16-120-008-0000 20-16-120-008-0000 20-16-129-043-0000 20-16-129-043-0000 20-15-123-013-0000 20-16-102-0977-0000 20-16-402-005-0000 20-16-418-007-0000 20-16-418-007-0000 20-16-418-007-0000 20-16-418-007-0000 20-16-418-007-0000 20-16-418-007-0000 20-16-418-007-0000 20-16-418-007-0000 20-16-418-007-0000 20-16-418-007-0000 20-16-418-007-0000 20-16-418-007-0000 20-16-418-009-0000 20-16-418-009-0000 20-18-12-018-0000 20-08-112-0000 20-08-112-0000 20-08-112-0000 20-08-112-0000 20-08-112-0000 20-08-112-0000 20-08-112-0000 20-08-112-0000 20-08-112-0000 20-08-112-0000 20-08-112-0000 20-08-112-0000 20-08-112-0000 20-08-112-0000 20-08-112-0000 20-08-112-0000 20-08-112-0000 20-08-112-0000 20-08-112-0000 20-08-112-0000 20-08-112-0000 20-08-112-0000 20-08-112-0000 20-08-112-0000 20-08-112-0000 20-08-112-0000 20-08-112-0000 20-08-112-0000 20-08-112-0010000 20-08-112-001-0000 20-08-112-001-0000 20-08-112-001-0000 20-08-112-001-0000 20-08-112-001-0000 20-08-112-001-0000 20-08-112-001-0000 20-08-112-001-0000 20-08-112-001-0000 20-08-112-001-0000 20-08-112-001-0000 20-08-112-001-0000 20-08-112-001-0000 20-08-112-001-0000 | 615 E 63RD ST 5743 S PRAIRIE AVE 5800 S PRINCETON AVE 5831 S HALSTED ST 5839 S HALSTED ST 5529 S STEWART AVE 6125 S STEWART AVE 5756 S PERRY AVE 5814 S CALUMET AVE 5814 S CALUMET AVE 5922 S PRINCETON AVE 5922 S PRINCETON AVE 5941 W 59TH PL 6159 S PRINCETON AVE 5945 S PRINCETON AVE 5945 S PRINCETON AVE 5040 S ASHLAND AVE 5040 S ASHLAND AVE 5049 S ASHLAND AVE 5151 W 515T ST 4951 S HALSTED ST 4951 S HALSTED ST 5201 S SANGAMON ST 5201 S ASHCAND ST 5202 S SANGAMON ST 5303 S INDIANA AVE 831 W 53RD PL 831 S HALSTED ST 6038 S INDIANA AVE 831 W 53RD PL 831 S MORGAN ST 5338 S HALSTED ST 5338 S HALSTED ST 5338 S HALSTED ST 5340 S DR MARTIN LUTHER KING JR DR 21 E 56TH ST 5101 S MAY ST 5110 W 51ST ST | Owned by City | | B3-3 RM-5 RS-3 C1-2 M1-2 RS-3 RS-3 RS-3 RS-3 RS-3 RS-3 RS-3 RS-3 | 20 WOODLAWN 20 WASHINGTON PARK 20 ENGLEWOOD 20 NEW CITY | Unverified | | - |
| 20-22-204-004-0000 20-15-117-009-0000 20-16-117-009-0000 20-16-100-026-0000 20-16-100-026-0000 20-16-120-008-0000 20-16-120-008-0000 20-16-219-043-0000 20-16-219-043-0000 20-16-219-043-0000 20-16-418-007-0000 20-16-418-007-0000 20-16-418-007-0000 20-16-418-007-0000 20-16-418-007-0000 20-16-418-007-0000 20-16-418-007-0000 20-16-418-007-0000 20-16-418-007-0000 20-16-418-007-0000 20-16-418-007-0000 20-16-418-007-0000 20-16-418-007-0000 20-16-400-019-0000 20-16-400-019-0000 20-08-124-001-0000 20-08-124-001-0000 20-08-125-041-0000 20-08-106-042-0000 20-08-412-022-0000 20-08-412-022-0000 20-08-412-022-0000 20-08-412-010-0000 20-08-412-010-0000 20-08-412-010-0000 20-08-412-010-0000 20-08-412-010-0000 20-08-412-011-0000 20-08-412-011-0000 20-08-412-011-0000 20-08-412-011-0000 20-08-412-011-0000 20-08-412-011-0000 20-08-412-011-0000 20-08-412-011-0000 20-08-412-011-0000 20-08-412-011-0000 20-08-412-011-0000 20-08-412-012-0000 20-08-412-012-0000 20-08-412-012-0000 20-08-412-012-0000 20-08-412-012-0000 20-08-412-012-0000 20-08-412-012-0000 20-08-412-012-0000 20-08-412-012-0000 20-08-412-012-0000 20-08-412-012-0000 20-08-412-012-0000 20-08-412-012-0000 20-08-412-012-0000 20-08-412-012-0000 20-08-412-012-0000 20-08-412-012-0000 20-08-412-012-0000 20-08-412-012-0000 20-08-412-012-0000 20-08-412-012-0000 20-08-412-012-0000 20-08-412-012-0000 20-08-412-012-0000 20-08-412-012-0000 20-08-412-012-0000 20-08-412-012-0000 20-08-412-012-0000 20-08-412-012-0000 20-08-412-012-0000 20-08-412-012-0000 20-08-412-012-0000 20-08-412-012-0000 20-08-412-012-0000 20-08-412-012-0000 20-08-412-012-0000 20-08-412-012-0000 20-08-412-012-0000 20-08-412-012-0000 20-08-412-012-0000 20-08-412-012-0000 | 615 E 63RD ST 5743 S PRAIRIE AVE 5800 S PRINCETON AVE 5831 S HALSTED ST 5839 S HALSTED ST 5529 S STEWART AVE 6125 S STEWART AVE 5756 S PERRY AVE 5814 S CALUMET AVE 5814 S CALUMET AVE 5822 S PRINCETON AVE 5834 S COMPANY 5834 S PRINCETON AVE 5834 S PRINCETON AVE 5834 NOT STAN STAN STAN STAN STAN STAN STAN STA | Owned by City | | B3-3 RM-5 RS-3 C1-2 M1-2 RS-3 RS-3 RS-3 RS-3 RS-3 RS-3 RS-3 RS-3 | 20 WOODLAWN 20 WASHINGTON PARK 20 ENGLEWOOD 20 NEW CITY 20 WASHINGTON PARK 20 WASHINGTON PARK 20 WASHINGTON PARK 20 WASHINGTON PARK 20 NEW CITY | Unverified | | - |
| 20-22-204-004-0000 20-15-117-009-0000 20-16-117-009-0000 20-16-100-026-0000 20-16-100-026-0000 20-16-120-008-0000 20-16-120-008-0000 20-16-219-043-0000 20-16-219-043-0000 20-16-219-043-0000 20-16-418-007-0000 20-16-418-007-0000 20-16-418-007-0000 20-16-418-007-0000 20-16-418-007-0000 20-16-418-007-0000 20-16-418-007-0000 20-16-418-007-0000 20-16-418-007-0000 20-16-418-007-0000 20-16-418-007-0000 20-16-418-007-0000 20-16-418-007-0000 20-16-400-019-0000 20-16-400-019-0000 20-08-124-001-0000 20-08-124-001-0000 20-08-125-041-0000 20-08-106-042-0000 20-08-412-022-0000 20-08-412-022-0000 20-08-412-022-0000 20-08-412-010-0000 20-08-412-010-0000 20-08-412-010-0000 20-08-412-010-0000 20-08-412-010-0000 20-08-412-011-0000 20-08-412-011-0000 20-08-412-011-0000 20-08-412-011-0000 20-08-412-011-0000 20-08-412-011-0000 20-08-412-011-0000 20-08-412-011-0000 20-08-412-011-0000 20-08-412-011-0000 20-08-412-011-0000 20-08-412-012-0000 20-08-412-012-0000 20-08-412-012-0000 20-08-412-012-0000 20-08-412-012-0000 20-08-412-012-0000 20-08-412-012-0000 20-08-412-012-0000 20-08-412-012-0000 20-08-412-012-0000 20-08-412-012-0000 20-08-412-012-0000 20-08-412-012-0000 20-08-412-012-0000 20-08-412-012-0000 20-08-412-012-0000 20-08-412-012-0000 20-08-412-012-0000 20-08-412-012-0000 20-08-412-012-0000 20-08-412-012-0000 20-08-412-012-0000 20-08-412-012-0000 20-08-412-012-0000 20-08-412-012-0000 20-08-412-012-0000 20-08-412-012-0000 20-08-412-012-0000 20-08-412-012-0000 20-08-412-012-0000 20-08-412-012-0000 20-08-412-012-0000 20-08-412-012-0000 20-08-412-012-0000 20-08-412-012-0000 20-08-412-012-0000 20-08-412-012-0000 20-08-412-012-0000 20-08-412-012-0000 20-08-412-012-0000 20-08-412-012-0000 | 615 E 63RD ST 5743 S PRAIRIE AVE 5800 S PRINCETON AVE 5831 S HALSTED ST 5839 S HALSTED ST 5529 S STEWART AVE 6125 S STEWART AVE 5756 S PERRY AVE 5814 S CALUMET AVE 5814 S CALUMET AVE 5922 S PRINCETON AVE 5922 S PRINCETON AVE 5941 W 59TH PL 6159 S PRINCETON AVE 5945 S PRINCETON AVE 5945 S PRINCETON AVE 5040 S ASHLAND AVE 5040 S ASHLAND AVE 5049 S ASHLAND AVE 5151 W 515T ST 4951 S HALSTED ST 4951 S HALSTED ST 5201 S SANGAMON ST 5201 S ASHCAND ST 5202 S SANGAMON ST 5303 S INDIANA AVE 831 W 53RD PL 831 S HALSTED ST 6038 S INDIANA AVE 831 W 53RD PL 831 S MORGAN ST 5338 S HALSTED ST 5338 S HALSTED ST 5338 S HALSTED ST 5340 S DR MARTIN LUTHER KING JR DR 21 E 56TH ST 5101 S MAY ST 5110 W 51ST ST | Owned by City | | B3-3 RM-5 RS-3 C1-2 M1-2 RS-3 RS-3 RS-3 RS-3 RS-3 RS-3 RS-3 RS-3 | 20 WOODLAWN 20 WASHINGTON PARK 20 ENGLEWOOD 20 NEW CITY | Unverified | | - |
| 20-22-204-004-0000 20-15-117-009-0000 20-16-110-0026-0000 20-16-100-026-0000 20-16-120-008-0000 20-16-120-008-0000 20-16-120-008-0000 20-16-129-013-0000 20-16-129-013-0000 20-16-102-097-0000 20-16-102-097-0000 20-16-400-035-0000 20-16-418-007-0000 20-16-418-007-0000 20-16-418-007-0000 20-16-418-007-0000 20-15-413-019-0000 20-15-413-019-0000 20-15-421-031-0000 20-16-400-039-0000 20-18-141-001-0000 20-08-124-001-0000 20-08-124-001-0000 20-08-124-001-0000 20-08-121-004-0000 20-08-121-004-0000 20-08-412-002-0000 20-08-410-009-0000 20-08-410-009-0000 20-08-410-009-0000 20-08-410-009-0000 20-08-410-009-0000 20-08-410-009-0000 20-08-410-009-0000 20-08-410-009-0000 20-08-410-009-0000 20-08-410-009-0000 20-08-410-009-0000 20-08-410-009-0000 20-08-410-001-0000 20-08-410-001-0000 20-08-410-001-0000 20-08-410-001-0000 20-08-412-044-0000 20-08-412-044-0000 20-08-412-044-0000 20-08-412-044-0000 20-08-412-044-0000 20-08-412-044-0000 20-08-412-004-0000 20-08-412-044-0000 20-08-412-044-0000 20-08-412-004-0000 | 615 E 63RD ST 5743 S PRAIRIE AVE 5800 S PRINCETON AVE 5831 S HALSTED ST 5839 S HALSTED ST 5529 S STEWART AVE 6125 S STEWART AVE 5756 S PERRY AVE 5814 S CALUMET AVE 5814 S CALUMET AVE 5822 S PRINCETON AVE 5834 S PRINCETON AVE 5834 S PRINCETON AVE 5834 NOWER STEPPER STEPP | Owned by City | | B3-3 RM-5 RS-3 C1-2 M1-2 RS-3 RS-3 RS-3 RS-3 RS-3 RS-3 RS-3 RS-3 | 20 WOODLAWN 20 WASHINGTON PARK 20 ENGLEWOOD 20 NEW CITY 20 WASHINGTON PARK 20 WASHINGTON PARK 20 WASHINGTON PARK 20 WASHINGTON PARK 20 NEW CITY | Unverified | | - |
| 20-22-204-004-0000 20-15-117-009-0000 20-16-110-0026-0000 20-16-100-026-0000 20-16-120-008-0000 20-16-120-008-0000 20-16-120-008-0000 20-16-129-043-0000 20-16-129-043-0000 20-15-123-013-0000 20-16-129-077-0000 20-16-102-077-0000 20-16-418-007-0000 20-16-418-007-0000 20-16-418-007-0000 20-16-418-007-0000 20-16-418-007-0000 20-16-418-007-0000 20-16-418-007-0000 20-16-418-007-0000 20-16-418-007-0000 20-16-418-007-0000 20-16-418-007-0000 20-16-418-007-0000 20-16-418-019-0000 20-16-400-019-0000 20-16-400-019-0000 20-08-112-001-0000 20-08-112-001-0000 20-08-112-001-0000 20-08-110-010-0000 20-08-110-010-0000 20-08-110-010-0000 20-08-110-010-0000 20-08-110-010-0000 20-08-110-010-0000 20-08-110-010-0000 20-08-110-010-0000 20-08-110-010-0000 20-08-110-010-0000 20-08-110-010-0000 20-08-110-010-0000 20-08-110-010-0000 20-08-110-010-0000 20-08-110-010-0000 20-08-110-010-0000 20-08-110-010-0000 20-08-110-010-0000 20-08-110-010-0000 20-08-110-010-0000 20-08-110-010-0000 20-08-110-010-0000 20-08-110-010-0000 20-08-110-010-0000 20-08-110-010-0000 20-08-110-010-0000 20-08-110-010-0000 20-08-110-010-0000 20-08-110-010-0000 20-08-110-010-0000 20-08-110-010-0000 20-08-110-010-0000 20-08-110-010-0000 20-08-110-010-0000 20-08-110-010-0000 20-08-110-010-0000 20-08-110-010-0000 20-08-110-010-0000 20-08-110-010-0000 20-08-110-010-0000 20-08-110-010-0000 20-08-110-010-0000 20-08-110-010-0000 20-08-110-010-0000 20-08-110-010-0000 20-08-110-010-0000 20-08-110-010-0000 20-08-110-010-0000 20-08-110-010-0000 20-08-110-010-0000 20-08-110-010-0000 20-08-110-010-0000 20-08-110-010-0000 20-08-110-010-0000 20-08-110-010-0000 20-08-110-010-0000 20-08-110-010-0000 20-08-110-010-0000 20-08-110-010-0000 20-08-110-010-0000 20-08-110-010-0000 20-08-110-010-0000 20-08-110-010-0000 20-08-110-010-0000 20-08-110-010-0000 20-08-110-010-0000 20-08-110-010-0000 20-08-110-010-0000 20-08-110-010-0000 20-08-110-010-0000 20-08-110-010-0000 | 615 E 63RD ST 5743 S PRAIRIE AVE 5800 S PRINCETON AVE 5631 S HALSTED ST 5839 S HALSTED ST 5839 S TEWART AVE 6125 S STEWART AVE 6125 S STEWART AVE 6125 S STEWART AVE 6125 S STEWART AVE 5814 S CALUMET AVE 5834 S LOWE AVE 5922 S PRINCETON AVE 5934 S LOWE AVE 5922 S PRINCETON AVE 341 W 59TH PL 6159 S PRINCETON AVE 5945 S PRINCETON AVE 5945 S PRINCETON AVE 5945 S PRINCETON AVE 5045 S ASHLAND AVE 5049 S ASHLAND AVE 5049 S ASHLAND AVE 5049 S ASHLAND AVE 5049 S ASHLAND AVE 5114 W 515T ST 4951 S HALSTED ST 4951 S HALSTED ST 5221 S ABERDEEN ST 5222 S ANGAMON ST 5355 S MAY ST 5038 S INDIANA AVE 831 W 53RD PL 4801 S MORGAN ST 5338 S HALSTED ST 5540 S OR MARTIN LUTHER KING JR DR 21 E 56TH ST 5101 S MAY ST | Owned by City | | B3-3 RM-5 RS-3 C1-2 M1-2 RS-3 RS-3 RS-3 RS-3 RS-3 RS-3 RS-3 RS-3 | 20 WOODLAWN 20 WASHINGTON PARK 20 ENGLEWOOD 20 ENGLEWOOD 20 ENGLEWOOD 20 ENGLEWOOD 20 ENGLEWOOD 20 WASHINGTON PARK 20 ENGLEWOOD 20 NEW CITY | Unverified | | - |
| 20-22-204-004-0000 20-15-117-009-0000 20-16-117-009-0000 20-16-100-026-0000 20-16-100-026-0000 20-16-120-008-0000 20-16-120-008-0000 20-16-219-043-0000 20-16-219-043-0000 20-16-219-043-0000 20-16-418-017-0000 20-16-418-007-0000 20-16-418-007-0000 20-16-418-007-0000 20-16-418-007-0000 20-16-418-007-0000 20-16-418-007-0000 20-16-418-019-0000 20-16-418-019-0000 20-16-418-019-0000 20-16-418-019-0000 20-16-418-019-0000 20-16-418-019-0000 20-16-418-019-0000 20-16-418-019-0000 20-16-418-019-0000 20-16-418-019-0000 20-16-418-019-0000 20-18-12-019-0000 20-08-12-019-0000 20-08-12-019-0000 20-08-12-019-0000 20-08-12-019-0000 20-08-12-019-0000 20-08-12-019-0000 20-08-12-019-0000 20-08-12-019-0000 20-08-12-019-0000 20-08-12-019-0000 20-08-12-019-0000 20-08-12-019-0000 20-08-12-019-0000 20-08-12-019-0000 20-08-12-019-0000 20-08-12-019-0000 20-08-12-019-0000 20-08-12-019-0000 20-08-12-019-0000 20-08-12-019-0000 20-08-12-019-0000 20-08-12-019-0000 20-08-12-019-0000 20-08-12-019-0000 20-08-12-019-0000 20-08-12-019-0000 20-08-12-019-0000 20-08-12-019-0000 20-08-12-019-0000 20-08-12-019-0000 20-08-12-019-0000 20-08-12-019-0000 20-08-12-019-0000 20-08-12-019-0000 20-08-12-019-0000 20-08-12-019-0000 20-08-12-019-0000 | 615 E 63RD ST 5743 S PRAIRIE AVE 5800 S PRINCETON AVE 5831 S HALSTED ST 5839 S HALSTED ST 5529 S STEWART AVE 6125 S STEWART AVE 5756 S PERRY AVE 5814 S CALUMET AVE 5814 S CALUMET AVE 5822 S PRINCETON AVE 5834 S COMPANY 5834 S PRINCETON AVE 5834 S PRINCETON AVE 5834 S PRINCETON AVE 5836 S PRINCETON AVE 5836 S PRINCETON AVE 5836 S PRINCETON AVE 5845 S PRINCETON AVE 5846 S PRINCETON AVE 5847 S PRINCETON AVE 5847 S PRINCETON AVE 5848 S PRINCETON AVE 5849 S PRINCETON AVE | Owned by City | | B3-3 RM-5 RS-3 C1-2 M1-2 RS-3 RS-3 RS-3 RS-3 RS-3 RS-3 RS-3 RS-3 | 20 WOODLAWN 20 WASHINGTON PARK 20 ENGLEWOOD 20 WOODLAWN 20 WOODLAWN 20 WOODLAWN 20 ENGLEWOOD 20 NEW CITY | Unverified | | - |
| 20-22-204-004-0000 20-15-117-009-0000 20-16-110-0026-0000 20-16-120-008-0000 20-16-120-008-0000 20-16-120-008-0000 20-16-120-008-0000 20-16-129-003-0000 20-16-219-003-0000 20-16-102-097-0000 20-16-400-035-0000 20-16-402-005-0000 20-16-418-007-0000 20-16-418-007-0000 20-16-418-007-0000 20-15-413-019-0000 20-15-413-019-0000 20-15-421-031-0000 20-15-421-031-0000 20-08-124-001-0000 20-08-124-001-0000 20-08-124-001-0000 20-08-121-001-0000 20-08-121-001-0000 20-08-121-001-0000 20-08-121-001-0000 20-08-121-001-0000 20-08-121-001-0000 20-08-121-001-0000 20-08-121-001-0000 20-08-121-001-0000 20-08-121-001-0000 20-08-121-001-0000 20-08-121-001-0000 20-08-121-001-0000 20-08-121-001-0000 20-08-121-001-0000 20-08-121-001-0000 20-08-121-001-0000 20-08-121-001-0000 20-08-121-001-0000 20-08-121-001-0000 20-08-121-001-0000 20-08-121-001-0000 20-08-121-001-0000 20-08-121-001-0000 20-08-121-001-0000 20-08-121-001-0000 20-08-121-001-0000 20-08-121-001-0000 20-08-121-001-0000 20-08-121-001-0000 20-08-121-001-0000 20-08-121-001-0000 20-08-121-0000 20-08-121-0000 20-08-121-0000 20-08-121-0000 | 615 E 63RD ST 5743 S PRAIRIE AVE 5800 S PRINCETON AVE 5631 S HALSTED ST 5839 S HALSTED ST 5839 S HALSTED ST 5839 S FREWART AVE 6125 S STEWART AVE 6125 S STEWART AVE 6125 S STEWART AVE 5134 S CALUMET AVE 5634 S LOWE AVE 9922 S PRINCETON AVE 341 W 59TH PL 6139 S PRINCETON AVE 341 W 59TH PL 6139 S PRINCETON AVE 346 W 60TH PL 6110 S LANGLEY AVE 652 E 63RD ST 330 W 59TH PL 5001 S ASHLAND AVE 5049 S ASHLAND AVE 5049 S ASHLAND AVE 1514 W 515T ST 4951 S HALSTED ST 4951 S HALSTED ST 5221 S ABREDEEN ST 5202 S SANGAMON ST 5355 S MAY ST 5038 S INDIANA AVE 831 W 53RD PL 4801 S MORGAN ST 5358 S HALSTED ST 5540 S DR MARTIN LUTHER KING JR DR 21 E 56TH ST 5101 S MAY ST 5110 W 515T ST 5152 S CARPENTER ST 5156 S CARPENTER ST 5156 S CARPENTER ST 5156 S CARPENTER ST 5363 S MA MARTIN LUTHER KING JR DR 5919 S WABASSH AVE | Owned by City | | B3-3 RM-5 RS-3 C1-2 M1-2 RS-3 RS-3 RS-3 RS-3 RS-3 RS-3 RS-3 RS-3 | 20 WOODLAWN 20 WASHINGTON PARK 20 ENGLEWOOD 20 ENGLEWOOD 20 ENGLEWOOD 20 ENGLEWOOD 20 ENGLEWOOD 20 ENGLEWOOD 20 WASHINGTON PARK 20 ENGLEWOOD 20 NEW CITY 20 N | Unverified | | - |
| 20-22-204-004-0000 20-15-117-009-0000 20-16-110-0026-0000 20-16-100-026-0000 20-16-120-008-0000 20-16-120-008-0000 20-16-120-008-0000 20-16-129-043-0000 20-16-129-043-0000 20-16-129-043-0000 20-16-129-043-0000 20-16-129-077-0000 20-16-418-007-0000 20-16-418-007-0000 20-16-418-007-0000 20-16-418-007-0000 20-16-418-007-0000 20-16-418-007-0000 20-16-418-007-0000 20-16-418-007-0000 20-16-418-007-0000 20-16-418-007-0000 20-16-418-007-0000 20-16-418-007-0000 20-16-418-019-0000 20-16-418-019-0000 20-16-418-019-0000 20-16-418-019-0000 20-08-128-018-018-018-018-018-018-018-018-018-01 | 615 E 63RD ST 5743 S PRAIRIE AVE 5800 S PRINCETON AVE 5831 S HALSTED ST 5839 S HALSTED ST 5529 S STEWART AVE 6125 S STEWART AVE 6125 S STEWART AVE 5756 S PERRY AVE 5814 S CALUMET AVE 5814 S CALUMET AVE 5824 S LOWE AVE 5922 S PRINCETON AVE 5941 W 59TH PL 6139 S PRINCETON AVE 5945 S PRINCETON AVE 5945 S PRINCETON AVE 5945 S PRINCETON AVE 5945 S PRINCETON AVE 5045 S PRINCETON AVE 5047 S | Owned by City Ow | | B3-3 RM-5 RS-3 C1-2 M1-2 RS-3 RS-3 RS-3 RS-3 RS-3 RS-3 RS-3 RS-3 | 20 WOODLAWN 20 WASHINGTON PARK 20 ENGLEWOOD 20 WOODLAWN 20 WOODLAWN 20 WOODLAWN 20 WOODLAWN 20 WOODLAWN 20 ENGLEWOOD 20 NEW CITY | Unverified | | - |
| 20-22-204-004-0000 20-15-117-009-0000 20-16-117-009-0000 20-16-100-026-0000 20-16-100-026-0000 20-16-120-008-0000 20-16-120-008-0000 20-16-415-012-0000 20-16-415-012-0000 20-16-415-012-0000 20-16-413-0000 20-16-4102-035-0000 20-16-418-007-0000 20-16-418-007-0000 20-16-418-007-0000 20-16-418-007-0000 20-16-418-007-0000 20-16-418-019-0000 20-16-418-019-0000 20-16-418-019-0000 20-16-400-019-0000 20-16-400-019-0000 20-16-400-019-0000 20-08-125-041-0000 20-08-125-041-0000 20-08-125-041-0000 20-08-125-041-0000 20-08-125-041-0000 20-08-106-042-0000 20-08-106-042-0000 20-08-106-042-0000 20-08-106-042-0000 20-08-106-042-0000 20-08-106-042-0000 20-08-106-042-0000 20-08-106-042-0000 20-08-106-042-0000 20-08-106-042-0000 20-08-106-042-0000 20-08-106-042-0000 20-08-106-042-0000 20-08-106-042-0000 20-08-106-042-0000 20-08-11-010-0000 20-08-11-010-0000 20-08-11-010-0000 20-08-11-010-0000 20-08-11-010-0000 20-08-11-010-0000 20-08-11-010-0000 20-08-11-010-0000 20-08-11-010-0000 20-08-11-010-0000 20-08-11-010-0000 20-08-11-010-0000 20-08-11-010-0000 20-08-11-010-0000 20-08-11-010-0000 20-08-11-010-0000 20-08-11-010-0000 20-08-11-010-0000 20-08-11-010-0000 20-08-11-0000 20-08-11-0000 20-08-11-0000 20-08-11-0000 20-08-11-0000 20-08-11-0000 20-08-11-0000 20-08-11-0000 20-08-11-0000 20-08-11-0000 20-08-11-0000 20-08-11-0000 20-08-11-0000 20-08-11-0000 20-08-11-0000 20-08-11-0000 20-08-11-0000 20-08-11-0000 20-08-11-0000 20-08-11-0000 20-08-11-0000 20-08-11-0000 20-08-11-0000 20-08-11-0000 20-08-11-0000 20-08-11-0000 20-08-11-0000000 20-08-11-00000 20-08-11-00000000000 20-08-11-0000000000000000000000000000000 | 615 E 63RD ST 5743 S PRAIRIE AVE 5800 S PRINCETON AVE 5831 S HALSTED ST 5839 S HALSTED ST 5529 S STEWART AVE 6125 S STEWART AVE 5756 S PERRY AVE 5814 S CALUMET AVE 5814 S CALUMET AVE 5834 S LOWE AVE 5922 S PRINCETON AVE 5941 S PRINCETON AVE 5945 S PRINCETON AVE 5946 W 6071 PL 5011 S ASHLAND AVE 5049 S ASHLAND AVE 5049 S ASHLAND AVE 5049 S ASHLAND AVE 5114 W 51ST ST 5952 S LOOMIS BLVD 4757 S THROOP ST 1222 W 52ND ST 5222 S ARGAMON ST 5355 S RMAY ST 5038 S INDIAMA AVE 831 W 53RD PL 4801 S MORGAN ST 5355 MAY ST 5100 S MAY ST 5110 W 51ST ST 5152 S CARPENTER ST 5005 S ADA ST 5353 S HALSTED ST 5824 S DR MARTIN LUTHER KING JR DR 5919 S WARASH AVE 920 W 51ST PL | Owned by City | | B3-3 RM-5 RS-3 C1-2 M1-2 RS-3 RS-3 RS-3 RS-3 RS-3 RS-3 RS-3 RS-3 | 20 WOODLAWN 20 WASHINGTON PARK 20 ENGLEWOOD 20 WASHINGTON PARK 20 ENGLEWOOD 20 WOODLAWN 20 WOODLAWN 20 WOODLAWN 20 ENGLEWOOD 20 NEW CITY 20 NEW C | Unverified | | - |
| 20-22-204-004-0000 20-15-117-009-0000 20-16-110-0026-0000 20-16-100-0026-0000 20-16-120-008-0000 20-16-120-008-0000 20-16-120-0010000 20-16-415-012-0000 20-16-415-012-0000 20-16-415-012-0000 20-16-412-007-0000 20-16-412-007-0000 20-16-412-007-0000 20-16-412-007-0000 20-16-413-007-0000 20-16-413-007-0000 20-16-413-019-0000 20-16-413-019-0000 20-16-407-019-0000 20-16-407-019-0000 20-16-407-019-0000 20-16-407-019-0000 20-16-407-019-0000 20-16-407-019-0000 20-16-407-019-0000 20-16-407-019-0000 20-16-407-019-0000 20-16-407-019-0000 20-16-407-019-0000 20-16-407-019-0000 20-12-019-011-0000 20-08-110-019-0000 20-08-110-019-0000 20-08-110-019-0000 20-08-110-019-0000 20-08-110-019-0000 20-08-110-019-0000 20-08-110-019-0000 20-08-110-010-0000 20-08-110-010-0000 20-08-110-010-0000 20-08-110-010-0000 20-08-110-010-0000 20-08-110-010-0000 20-08-110-010-0000 20-08-110-010-0000 20-08-110-010-0000 20-08-110-010-0000 20-08-110-010-0000 20-08-110-010-0000 20-08-110-010-0000 20-08-110-010-0000 20-15-110-010-0000 20-15-110-010-0000 20-15-110-010-0000 20-15-110-010-0000 20-15-110-010-0000 20-15-110-010-0000 20-15-110-010-0000 20-15-110-010-0000 20-15-110-010-0000 20-15-110-010-0000 20-15-110-010-0000 20-15-110-010-0000 20-15-110-010-0000 20-15-110-010-0000 20-15-110-010-0000 20-15-110-010-0000 20-15-110-010-0000 20-15-110-010-0000 20-15-110-010-0000 20-15-110-010-0000 20-15-110-010-0000 20-15-110-010-0000 20-15-110-010-0000 20-15-110-010-0000 20-15-110-010-0000 20-15-110-010-0000 20-15-110-010-0000 20-15-110-010-0000 20-15-110-010-0000 20-15-110-010-0000 20-15-110-010-0000 20-15-110-010-0000 20-15-110-010-0000 20-15-110-010-0000 20-15-110-010-0000 20-15-110-010-0000 20-15-110-010-0000 20-15-110-010-0000 20-15-110-010-0000 20-15-110-010-0000 20-15-110-010-0000 20-15-110-010-0000 20-15-110-010-0000 20-15-110-010-0000 20-15-110-010-0000 20-15-110-010-0000 20-15-110-010-0000 20-15-110-010-0000 20-15-110-0000 20-15-110-0000 20-15-110-0000 20-15-110-0000 | 615 E 63RD ST 5743 S PRAIRIE AVE 5800 S PRINCETON AVE 5831 S HALSTED ST 5839 S HALSTED ST 5529 S STEWART AVE 6125 S STEWART AVE 6125 S STEWART AVE 5756 S PERRY AVE 5814 S CALUMET AVE 5814 S PRINCETON AVE 5815 S PRINCETON AVE 5815 S PRINCETON AVE 5816 S PRINCETON AVE 5810 S ASHLAND AVE 5810 S LANGLEY AVE 682 E 63RD ST 330 W 59TH PL 5001 S ASHLAND AVE 5049 S ASHLAND AVE 5114 W 51ST ST 5015 S ANGAMON ST 5321 S ABERDEEN ST 5202 S SANGAMON ST 5321 S ABERDEEN ST 5202 S SANGAMON ST 5325 S SANGAMON ST 5338 S HALSTED ST 5338 S HALSTED ST 5338 S HALSTED ST 5101 S MAY ST 1110 W 51ST ST 5102 S CARPENTER ST 5103 S MAY ST 5105 S CARPENTER ST 5105 S CARPENTER ST 5105 S CARPENTER ST 5333 S HALSTED ST 5334 S WARSSH AVE 5991 S WARASSH AVE 5920 W 51ST PL 5118 S HALSTED ST | Owned by City Ow | | B3-3 RM-5 RS-3 C1-2 M1-2 RS-3 RS-3 RS-3 RS-3 RS-3 RS-3 RS-3 RS-3 | 20 WOODLAWN 20 WASHINGTON PARK 20 ENGLEWOOD 20 NEW CITY | Unverified | | - |
| 20-22-204-004-0000 20-15-117-009-0000 20-16-100-026-0000 20-16-100-026-0000 20-16-120-008-0000 20-16-120-008-0000 20-16-120-008-0000 20-16-415-012-0000 20-16-415-012-0000 20-16-415-012-0000 20-16-413-013-0000 20-16-413-007-0000 20-16-418-007-0000 20-16-418-007-0000 20-16-418-007-0000 20-16-418-007-0000 20-16-418-007-0000 20-16-418-007-0000 20-16-418-007-0000 20-16-418-007-0000 20-16-418-007-0000 20-16-418-007-0000 20-16-418-007-0000 20-16-418-007-0000 20-16-418-001-0000 20-16-418-018-0000 20-16-418-018-0000 20-16-418-018-0000 20-111-008-0000 20-08-112-018-0000 20-08-112-018-0000 20-08-112-018-0000 20-08-112-018-0000 20-08-112-018-0000 20-08-118-018-018-018-018-018-018-018-018 | 615 E 63RD ST 5743 S PRAIRIE AVE 5800 S PRINCETON AVE 5831 S HALSTED ST 5839 S HALSTED ST 5529 S STEWART AVE 6125 S STEWART AVE 5756 S PERRY AVE 5814 S CALUMET AVE 5814 S CALUMET AVE 5824 S LOWE AVE 5822 S PRINCETON AVE 5834 S LOWE AVE 5822 S PRINCETON AVE 5834 I W 59TH PL 6139 S PRINCETON AVE 5845 S PRINCETON AVE 5851 S PRINCETON AVE 5852 S P | Owned by City Ow | | B3-3 RM-5 RS-3 C1-2 M1-2 RS-3 RS-3 RS-3 RS-3 RS-3 RS-3 RS-3 RS-3 | 20 WOODLAWN 20 WASHINGTON PARK 20 ENGLEWOOD 20 WOODLAWN 20 WOODLAWN 20 WOODLAWN 20 WOODLAWN 20 ENGLEWOOD 20 NEW CITY 2 | Unverified | | - |
| 20-22-204-004-0000 20-15-117-009-0000 20-16-100-026-0000 20-16-100-026-0000 20-16-120-008-0000 20-16-120-008-0000 20-16-120-008-0000 20-16-415-012-0000 20-16-415-012-0000 20-16-415-012-0000 20-16-413-013-0000 20-16-413-007-0000 20-16-418-007-0000 20-16-418-007-0000 20-16-418-007-0000 20-16-418-007-0000 20-16-418-007-0000 20-16-418-007-0000 20-16-418-007-0000 20-16-418-007-0000 20-16-418-007-0000 20-16-418-007-0000 20-16-418-007-0000 20-16-418-007-0000 20-16-418-001-0000 20-16-418-018-0000 20-16-418-018-0000 20-16-418-018-0000 20-111-008-0000 20-08-112-018-0000 20-08-112-018-0000 20-08-112-018-0000 20-08-112-018-0000 20-08-112-018-0000 20-08-118-018-018-018-018-018-018-018-018 | 615 E 63RD ST 5743 S PRAIRIE AVE 5800 S PRINCETON AVE 5831 S HALSTED ST 5839 S HALSTED ST 5529 S STEWART AVE 6125 S STEWART AVE 6125 S STEWART AVE 5756 S PERRY AVE 5814 S CALUMET AVE 5814 S PRINCETON AVE 5815 S PRINCETON AVE 5815 S PRINCETON AVE 5816 S PRINCETON AVE 5810 S ASHLAND AVE 5810 S LANGLEY AVE 682 E 63RD ST 330 W 59TH PL 5001 S ASHLAND AVE 5049 S ASHLAND AVE 5114 W 51ST ST 5015 S ANGAMON ST 5321 S ABERDEEN ST 5202 S SANGAMON ST 5321 S ABERDEEN ST 5202 S SANGAMON ST 5325 S SANGAMON ST 5338 S HALSTED ST 5338 S HALSTED ST 5338 S HALSTED ST 5101 S MAY ST 1110 W 51ST ST 5102 S CARPENTER ST 5103 S MAY ST 5105 S CARPENTER ST 5105 S CARPENTER ST 5105 S CARPENTER ST 5333 S HALSTED ST 5334 S WARSSH AVE 5991 S WARASSH AVE 5920 W 51ST PL 5118 S HALSTED ST | Owned by City Ow | | B3-3 RM-5 RS-3 C1-2 M1-2 RS-3 RS-3 RS-3 RS-3 RS-3 RS-3 RS-3 RS-3 | 20 WOODLAWN 20 WASHINGTON PARK 20 ENGLEWOOD 20 NEW CITY | Unverified | | - |
| 20-22-204-004-0000 20-15-117-009-0000 20-16-117-009-0000 20-16-100-026-0000 20-16-100-026-0000 20-16-120-008-0000 20-16-120-008-0000 20-16-415-012-0000 20-16-415-012-0000 20-16-415-012-0000 20-16-413-0000 20-16-413-0000 20-16-413-007-0000 20-16-418-007-0000 20-16-418-007-0000 20-16-418-007-0000 20-16-418-007-0000 20-16-418-007-0000 20-16-418-007-0000 20-16-418-007-0000 20-16-418-007-0000 20-16-418-001-0000 20-16-418-001-0000 20-16-418-001-0000 20-16-418-001-0000 20-16-418-001-0000 20-16-418-001-0000 20-16-418-001-0000 20-16-418-001-0000 20-16-418-001-0000 20-16-418-001-0000 20-16-418-001-0000 20-16-418-001-0000 20-16-418-001-0000 20-16-418-001-0000 20-16-418-001-0000 20-16-418-011-0000 20-16-418-011-0000 20-16-418-011-0000 20-16-418-011-0000 20-16-418-011-0000 20-16-418-011-0000 20-16-418-011-0000 20-16-418-011-0000 20-16-418-011-0000 20-16-418-011-0000 20-16-418-011-0000 20-16-418-011-0000 20-16-418-011-0000 20-16-418-011-0000 20-16-418-011-0000 20-16-418-011-0000 20-16-418-011-0000 20-16-418-011-0000 20-16-418-011-0000 20-16-418-011-0000 20-16-418-011-0000 20-16-418-011-0000 20-16-418-011-0000 20-16-418-011-0000 20-16-418-011-0000 20-16-418-011-0000 20-16-418-011-0000 20-16-418-011-0000 20-16-418-011-0000 20-16-418-011-0000 20-16-418-011-0000 20-16-418-011-0000 20-16-418-011-0000 20-16-418-011-0000 20-16-418-011-0000 20-16-418-011-0000 20-16-418-011-0000 20-16-418-011-0000 20-16-418-0000 20-16-418-0000 20-16-418-0000 20-16-418-0000 20-16-418-0000 20-16-418-0000 20-16-418-0000 20-16-418-0000 20-16-418-0000 20-16-418-0000 20-16-418-0000 20-16-418-0000 20-16-418-0000 20-16-418-0000 20-16-418-0000 20-16-418-0000 20-16-418-0000 20-16-418-0000 20-16-418-0000 20-16-418-0000 20-16-418-0000 20-16-418-0000 20-16-418-0000 20-16-418-0000 20-16-418-0000 20-16-418-0000 20-16-418-0000 20-16-418-0000 20-16-418-0000 20-16-418-0000 20-16-418-0000 20-16-418-0000 20-16-418-0000 20-16-418-0000 20-16-418-0000 20-16-418-0000 20-16-418-0000 20-16-418-0000 20-16-418-00000 20-16-418-0000 20-16-418-0000 20-16-418-0000 20-16-418-0000 20 | 615 E 63RD ST 5743 S PRAIRIE AVE 5800 S PRINCETON AVE 5831 S HALSTED ST 5839 S HALSTED ST 5529 S STEWART AVE 6125 S STEWART AVE 5756 S PERRY AVE 5814 S CALUMET AVE 5814 S CALUMET AVE 5824 S LOWE AVE 5822 S PRINCETON AVE 5834 S LOWE AVE 5822 S PRINCETON AVE 5834 I W 59TH PL 6139 S PRINCETON AVE 5845 S PRINCETON AVE 5851 S PRINCETON AVE 5852 S P | Owned by City Ow | | B3-3 RM-5 RS-3 C1-2 M1-2 RS-3 RS-3 RS-3 RS-3 RS-3 RS-3 RS-3 RS-3 | 20 WOODLAWN 20 WASHINGTON PARK 20 ENGLEWOOD 20 WOODLAWN 20 WOODLAWN 20 WOODLAWN 20 WOODLAWN 20 ENGLEWOOD 20 NEW CITY 2 | Unverified | | - |
| 20-22-204-004-0000 20-15-117-009-0000 20-16-100-026-0000 20-16-100-026-0000 20-16-120-008-0000 20-16-120-008-0000 20-16-120-008-0000 20-16-129-004-0000 20-16-129-004-0000 20-15-123-013-0000 20-16-102-007-0000 20-16-102-007-0000 20-16-402-005-0000 20-16-418-007-0000 20-16-418-007-0000 20-16-418-007-0000 20-16-418-007-0000 20-16-418-007-0000 20-16-418-007-0000 20-16-407-020-0000 20-16-407-020-0000 20-16-407-019-0000 20-08-124-001-0000 20-08-124-001-0000 20-08-124-001-0000 20-08-125-041-0000 20-08-106-002-0000 20-08-106-002-0000 20-08-106-002-0000 20-08-412-001-0000 20-08-412-001-0000 20-08-412-001-0000 20-08-412-001-0000 20-08-412-001-0000 20-08-412-001-0000 20-08-412-001-0000 20-08-412-001-0000 20-08-412-001-0000 20-08-412-001-0000 20-08-412-001-0000 20-08-412-001-0000 20-08-412-001-0000 20-08-412-001-0000 20-08-412-001-0000 20-08-412-001-0000 20-08-412-001-0000 20-08-412-001-0000 20-08-412-001-0000 20-08-412-001-0000 20-08-412-001-0000 20-08-412-001-0000 20-08-412-001-0000 20-08-412-001-0000 20-08-412-001-0000 20-08-412-001-0000 20-08-412-001-0000 20-08-412-001-0000 20-08-412-001-0000 20-08-412-001-0000 20-08-412-001-0000 20-08-412-001-0000 20-08-412-001-0000 20-08-412-001-0000 20-08-412-001-0000 20-08-412-001-0000 20-08-412-001-0000 20-08-412-001-0000 20-08-412-001-0000 20-08-412-001-0000 20-08-412-001-0000 20-08-412-001-0000 20-08-412-001-0000 20-08-412-001-0000 20-08-412-001-0000 20-08-412-001-0000 20-08-412-001-0000 20-08-412-001-0000 20-08-412-001-0000 20-08-412-001-0000 20-08-412-001-0000 20-08-412-001-0000 20-08-412-001-0000 20-08-412-001-0000 20-08-412-001-0000 20-08-412-001-0000 20-08-412-001-0000 20-08-412-001-0000 20-08-412-001-0000 20-08-412-001-0000 20-08-412-001-0000 20-08-412-001-0000 20-08-412-001-0000 20-08-412-001-0000 20-08-412-001-0000 20-08-412-001-0000 20-08-412-001-0000 20-08-412-001-0000 20-08-412-001-0000 20-08-412-001-0000 20-08-412-001-0000 20-08-412-001-0000 20-08-412-001-0000 20-08-412-001-0000 20-08-412-001-0000 20-08-412-001-0000 20-08-412-001-0000 20-08-412-001-0000 20-08-412-000 | 615 E 63RD ST 5743 S PRAIRIE AVE 5800 S PRINCETON AVE 5831 S HALSTED ST 5839 S HALSTED ST 5529 S STEWART AVE 5756 S PERNY AVE 5814 S CALUMET ON 5814 S CALUMET ON 5814 S CALUMET ON 5815 S PRINCETON AVE 5814 S CALUMET ON 5815 S PRINCETON AVE 5814 S CALUMET ON 5815 S PRINCETON AVE 5816 S FOR ST 5816 S FOR ST 5816 S FOR ST 5816 S S S FOR ST 5817 S T S S S S S S S S S S S S S S S S S | Owned by City Ow | | B3-3 RM-5 RS-3 C1-2 M1-2 RS-3 RS-3 RS-3 RS-3 RS-3 RS-3 RS-3 RS-3 | 20 WOODLAWN 20 WASHINGTON PARK 20 ENGLEWOOD 20 WASHINGTON PARK 20 ENGLEWOOD 20 WOODLAWN 20 WOODLAWN 20 ENGLEWOOD 20 NEW CITY 20 NEW | Unverified | | - |

| 20-08-130-003-0000 | 5007 S THROOP ST 5012 S ELIZABETH ST | Owned by City | - | RS-3 RS-3 | 20 NEW CITY 20 NEW CITY | Unverified Unverified | - |
|------------------------------------------|--------------------------------------------|--------------------------------|---|--------------|------------------------------------------|------------------------------------------|--------------|
| 20-08-130-023-0000 20-22-230-040-0000 | 712 E 67TH ST | Owned by City Owned by City | - | RT-4 | 20 WOODLAWN | Unverified | |
| 20-21-204-020-0000 | 6422 S HARVARD AVE | Owned by City | | RT-4 | 20 ENGLEWOOD | Unverified | |
| 20-22-205-003-0000 | 645 E 63RD ST | Owned by City | - | B3-3 | 20 WOODLAWN | Unverified | |
| 20-22-207-026-0000 | 6326 S COTTAGE GROVE AVE | Owned by City | - | B3-3 | 20 WOODLAWN | Unverified | |
| 20-22-209-030-0000 | 6438 S EBERHART AVE | Owned by City | - | RT-4 | 20 WOODLAWN | Unverified | |
| 20-15-312-008-0000 | 6141 S STATE ST | Owned by City | - | M1-2 | 20 WASHINGTON PARK | Unverified | |
| 20-16-302-014-0000 | 5938 S WALLACE ST | Owned by City | - | M1-2 | 20 ENGLEWOOD | Unverified | |
| 20-15-312-030-0000 | 6136 S STATE ST | Owned by City | - | M1-2 | 20 GREATER GRAND CROSSING | Unverified | - |
| 20-14-412-022-0000 | 1200 E 63RD ST | Owned by City | - | PD 723 | 20 WOODLAWN | Unverified | - |
| 20-14-317-006-0000 | 6225 S GREENWOOD AVE | Owned by City | - | RM-5 RS-3 | 20 WOODLAWN | Unverified | - |
| 20-16-313-016-0000 | 511 W 60TH PL | Owned by City | - | RT-4 | 20 ENGLEWOOD | Unverified | 6/18/1985 - |
| 20-21-121-022-0000 20-21-113-033-0000 | 6512 S STEWART AVE 6448 S EGGLESTON AVE | Owned by City Owned by City | - | RT-4 | 20 ENGLEWOOD 20 ENGLEWOOD | Verified Unverified | 0/16/1965 - |
| 20-21-113-033-0000 | 6411 S NORMAL BLVD | Owned by City | | RT-4 | 20 ENGLEWOOD 20 ENGLEWOOD | Unverified | |
| 20-21-113-004-0000 | 6351 S NORMAL BLVD | Owned by City | | RT-4 | 20 ENGLEWOOD 20 ENGLEWOOD | Unverified | |
| 20-21-104-017-0000 | 6334 S PARNELL AVE | Owned by City | _ | RT-4 | 20 ENGLEWOOD | Unverified | _ |
| 20-16-322-009-0000 | 523 W 62ND ST | Owned by City | _ | RS-3 | 20 ENGLEWOOD | Unverified | _ |
| 20-16-316-031-0000 | 502 W 61ST PL | Owned by City | | RS-3 | 20 ENGLEWOOD | Unverified | _ |
| 20-14-409-009-0000 | 6147 S KENWOOD AVE | Owned by City | - | RM-5 | 20 WOODLAWN | Partially Verified | 6/29/1971 - |
| 20-22-212-008-0000 | 6421 S ST LAWRENCE AVE | Owned by City | - | RT-4 | 20 WOODLAWN | Verified | 1/9/2006 - |
| 20-23-115-018-0000 | 6553 S INGLESIDE AVE | Owned by City | - | RT-4 | 20 WOODLAWN | Partially Verified | - |
| 20-23-218-012-0000 | 1437 E 65TH PL | Owned by City | - | RM-5 | 20 WOODLAWN | Partially Verified | |
| 20-23-106-014-0000 | 6411 S ELLIS AVE | Owned by City | - | RT-4 | 20 WOODLAWN | Partially Verified | |
| 20-16-309-009-0000 | 639 W 60TH ST | Owned by City | - | RS-3 | 20 ENGLEWOOD | Partially Verified | |
| 20-16-301-050-0000 | 5956 S LOWE AVE | Owned by City | - | RS-3 | 20 ENGLEWOOD | Partially Verified | - |
| 20-23-106-046-0000 | 6336 S GREENWOOD AVE | Owned by City | - | RT-4 | 20 WOODLAWN | Partially Verified | |
| 20-08-430-032-0000 20-15-417-001-0000 | 811 W 54TH PL | Owned by City | | B3-2 | 20 NEW CITY | Verified | 6/27/2005 - |
| | 6201 S VERNON AVE 6519 S NORMAL BLVD | Owned by City | - | RM-5 RT-4 | 20 WOODLAWN | Unverified | |
| 20-21-121-010-0000 20-21-111-007-0000 | 6404 S PARNELL AVE | Owned by City Owned by City | - | RT-4 | 20 ENGLEWOOD 20 ENGLEWOOD | Partially Verified Partially Verified | - |
| 20-21-111-007-0000 | 805 W 63RD ST | Owned by City | - | C1-2 | 20 ENGLEWOOD 20 ENGLEWOOD | Partially Verified | - |
| 20-16-314-033-0000 | 400 W 60TH ST | Owned by City | - | RS-3 | 20 ENGLEWOOD 20 ENGLEWOOD | Partially Verified | |
| 20-08-419-003-0000 | 5305 S MORGAN ST | Owned by City | _ | RS-3 | 20 NEW CITY | Verified Verified | 10/16/2000 - |
| 20-08-427-033-0000 | 918 W 54TH PL | Owned by City | _ | RS-3 | 20 NEW CITY | Verified | 9/10/2004 - |
| 20-09-317-024-0000 | 5300 S UNION AVE | Owned by City | | RS-3 | 20 NEW CITY | Verified | 1/24/2005 - |
| 20-16-220-027-0000 | 5740 S LAFAYETTE AVE | Owned by City | - | RS-3 | 20 WASHINGTON PARK | Verified | 8/14/1998 - |
| 20-16-212-019-0000 | 5726 S LA SALLE ST | Owned by City | - | RS-3 | 20 ENGLEWOOD | Verified | 6/21/1977 - |
| 20-08-409-029-0000 | 5214 S ABERDEEN ST | Owned by City | - | RS-3 | 20 NEW CITY | Verified | 1/7/1998 - |
| 20-23-218-002-0000 | 1400 E 65TH PL | Owned by City | - | RM-5 | 20 WOODLAWN | Unverified | |
| 20-23-212-025-0000 | 6449 S KIMBARK AVE | Owned by City | - | RS-2 | 20 WOODLAWN | Unverified | |
| 20-23-106-001-0000 | 1017 E 63RD ST | Owned by City | - | PD 723 | 20 WOODLAWN | Unverified | - |
| 20-08-305-009-0000 | 1301 W 51ST ST | Owned by City | - | B3-2 | 20 NEW CITY | Verified | 2/18/2004 - |
| 20-15-113-035-0000 | 5748 S WABASH AVE | Owned by City | - | RT-4 | 20 WASHINGTON PARK | Unverified | |
| 20-15-117-001-0000 | 5701 S PRAIRIE AVE | Owned by City | - | RM-5 | 20 WASHINGTON PARK | Unverified | - |
| 20-15-117-010-0000 | 5747 S PRAIRIE AVE | Owned by City | - | B3-3 | 20 WASHINGTON PARK | Unverified | - |
| 20-16-215-022-0000 | 5728 S STATE ST | Owned by City | - | C1-2 | 20 WASHINGTON PARK | Unverified | - |
| 20-16-100-027-0000 | 5633 S HALSTED ST | Owned by City | - | C1-2 | 20 ENGLEWOOD | Unverified | - |
| 20-16-101-018-0000 20-16-200-005-0000 | 5549 S EMERALD AVE 5523 S STEWART AVE | Owned by City Owned by City | - | RS-3 RS-3 | 20 ENGLEWOOD 20 ENGLEWOOD | Unverified Unverified | - |
| 20-15-118-006-0000 | 5719 S CALUMET AVE | Owned by City | - | RM-5 | 20 WASHINGTON PARK | Unverified | |
| 20-15-313-058-0000 | 6670 S MICHIGAN AVE | Owned by City | | RS-3 | 20 GREATER GRAND CROSSING | Unverified | |
| 20-15-123-007-0000 | 5831 S PRAIRIE AVE | Owned by City | _ | RM-5 | 20 WASHINGTON PARK | Unverified | _ |
| 20-15-405-007-0000 | 6000 S CHAMPLAIN AVE | Owned by City | | RM-5 | 20 WOODLAWN | Unverified | _ |
| 20-16-221-050-0000 | 5754 S STATE ST | Owned by City | - | C1-2 | 20 WASHINGTON PARK | Unverified | _ |
| 20-16-112-010-0000 | 5735 S HALSTED ST | Owned by City | - | C1-2 | 20 ENGLEWOOD | Unverified | |
| 20-15-421-032-0000 | 658 E 63RD ST | Owned by City | - | B3-3 | 20 WOODLAWN | Unverified | |
| 20-16-100-009-0000 | 5527 S HALSTED ST | Owned by City | - | B3-2 | 20 ENGLEWOOD | Unverified | - |
| 20-08-124-041-0000 | 5038 S JUSTINE ST | Owned by City | - | RT-4 | 20 NEW CITY | Unverified | |
| 20-08-124-044-0000 | 5046 S JUSTINE ST | Owned by City | - | RT-4 | 20 NEW CITY | Unverified | |
| 20-08-125-038-0000 | 1522 W 51ST ST | Owned by City | - | B3-2 | 20 NEW CITY | Unverified | - |
| 20-15-109-053-0000 | 5650 S INDIANA AVE | Owned by City | - | RM-5 | 20 WASHINGTON PARK | Unverified | - |
| 20-08-102-048-0000 | 4758 S BISHOP ST | Owned by City | | RT-4 | 20 NEW CITY | Unverified Unverified | |
| 20-08-307-001-0000 20-08-309-038-0000 | 1221 W 51ST ST 5244 S LAFLIN ST | Owned by City | - | B3-2 RS-3 | 20 NEW CITY 20 NEW CITY | Unverified | - |
| 20-08-409-022-0000 | 5257 S MAY ST | Owned by City Owned by City | | RS-3 | 20 NEW CITY | Unverified | |
| 20-15-309-032-0000 | 236 E 61ST ST | Owned by City | - | B3-2 | 20 WASHINGTON PARK | Unverified | |
| 20-09-301-005-0000 | 5117 S EMERALD AVE | Owned by City | | RS-3 | 20 NEW CITY | Unverified | |
| 20-09-301-024-0000 | 5110 S UNION AVE | Owned by City | | RS-3 | 20 NEW CITY | Unverified | _ |
| 20-08-313-042-0000 | 5346 S LAFLIN ST | Owned by City | - | RS-3 | 20 NEW CITY | Unverified | - |
| 20-08-317-035-0000 | 5440 S LAFLIN ST | Owned by City | - | RS-3 | 20 NEW CITY | Unverified | - |
| 20-08-426-006-0000 | 5415 S CARPENTER ST | Owned by City | - | RS-3 | 20 NEW CITY | Unverified | - |
| 20-08-401-034-0000 | 5128 S ABERDEEN ST | Owned by City | - | RS-3 | 20 NEW CITY | Unverified | - |
| 20-08-215-039-0000 | 5040 S ABERDEEN ST | Owned by City | - | RS-3 | 20 NEW CITY | Unverified | - |
| 20-08-129-008-0000 | 5015 S ADA ST | Owned by City | - | RS-3 | 20 NEW CITY | Unverified | - |
| 20-08-129-023-0000 | 5010 S THROOP ST | Owned by City | - | RS-3 | 20 NEW CITY | Unverified | = = |
| 20-15-124-029-0000 | 5842 S DR MARTIN LUTHER KING JR DR | Owned by City | - | RM-5 | 20 WASHINGTON PARK | Unverified | - |
| 20-15-102-016-0000 | 5520 S INDIANA AVE 227 E 55TH PL | Owned by City | - | RM-5 RM-5 | 20 WASHINGTON PARK 20 WASHINGTON PARK | Unverified | - |
| 20-15-105-012-0000 | | Owned by City | - | | | Unverified Unverified | - |
| 20-08-129-029-0000 20-08-129-037-0000 | 5026 S THROOP ST 1324 W 51ST ST | Owned by City Owned by City | | RS-3 B3-2 | 20 NEW CITY 20 NEW CITY | Unverified | |
| 20-08-303-036-0000 | 5134 S LOOMIS BLVD | Owned by City | _ | RT-4 | 20 NEW CITY | Unverified | - |
| 20-08-130-002-0000 | 5005 S THROOP ST | Owned by City | _ | RS-3 | 20 NEW CITY | Unverified | - |
| 20-08-130-006-0000 | 5015 S THROOP ST | Owned by City | - | RS-3 | 20 NEW CITY | Unverified | - |
| 20-15-304-012-0000 | 5949 S PRAIRIE AVE | Owned by City | - | RM-5 | 20 WASHINGTON PARK | Unverified | - |
| 20-15-304-030-0000 | 5925 S CALUMET AVE | Owned by City | - | RM-5 | 20 WASHINGTON PARK | Unverified | = = |
| 20-09-300-012-0000 | 5131 S HALSTED ST | Owned by City | - | C1-2 | 20 NEW CITY | Unverified | - |
| 20-09-300-014-0000 | 5137 S HALSTED ST | Owned by City | - | C1-2 | 20 NEW CITY | Unverified | - |
| 20-22-406-014-0000 | 6743 S EVANS AVE | Owned by City | - | RS-3 | 20 WOODLAWN | Unverified | - |
| 20-22-213-007-0000 | 6421 S CHAMPLAIN AVE | Owned by City | - | RT-4 | 20 WOODLAWN | Unverified | - |
| 20-22-222-050-0000 | 6530 S EVANS AVE | Owned by City | - | RT-4 | 20 WOODLAWN | Unverified | - |
| 20-16-212-003-0000 | 5711 S WENTWORTH AVE | Owned by City | - | C1-1 | 20 ENGLEWOOD | Partially Verified | = = |
| 20-14-317-007-0000 | 6233 S GREENWOOD AVE | Owned by City | - | RM-5 | 20 WOODLAWN | Unverified | = = |
| 20-15-311-011-0000 | 344 E 61ST ST | Owned by City | - | B2-1 | 20 WASHINGTON PARK | Partially Verified | - |
| 20-16-313-010-0000 | 535 W 60TH PL | Owned by City | - | RS-3 | 20 ENGLEWOOD | Unverified | - |
| 20-16-314-011-0000 20-16-309-020-0000 | 423 W 60TH PL 601 W 60TH ST | Owned by City Owned by City | - | RS-3 RS-3 | 20 ENGLEWOOD 20 ENGLEWOOD | Unverified Partially Verified | - |
| 20-16-302-006-0000 | 5937 S LOWE AVE | Owned by City | _ | M1-2 | 20 ENGLEWOOD 20 ENGLEWOOD | Unverified | - |
| | | o o y city | | | | | |
| 20-22-202-022-0000 | 6316 S RHODES AVE | Owned by City | - | RT-4 | 20 WOODLAWN | Unverified | - |
| 20-22-202-022-0000 20-21-120-012-0000 | 6316 S RHODES AVE 530 W 65TH PL | Owned by City Owned by City | - | RT-4 | 20 WOODLAWN 20 ENGLEWOOD | Unverified Verified | 10/4/1976 - |

| 20-21-121-011-0000 | 6521 S NORMAL BLVD | Owned by City | - | RT-4 | 20 ENGLEWOOD | Unverified | - |
|--------------------------------------------------------------------------------------------------------------------------------------------------------|---------------------------------------------------------------------------------------------------------|----------------------------------------------------------------------------------------------------|--------|--------------------------------------|------------------------------------------------------------------------------|------------------------------------------------------|---------------------------------------|
| 20-21-112-038-0000 | 512 W 65TH ST | Owned by City | - | RT-4 | 20 ENGLEWOOD | Unverified | |
| 20-21-114-009-0000 | 6425 S EGGLESTON AVE | Owned by City | - | RT-4 | 20 ENGLEWOOD | Unverified | |
| 20-21-105-009-0000 | 6331 S PARNELL AVE | Owned by City | - | RT-4 | 20 ENGLEWOOD 20 ENGLEWOOD | Unverified Unverified | - |
| 20-16-319-020-0000 | 546 W 62ND ST | Owned by City | - | RS-3 RS-3 | | | - |
| 20-16-320-025-0000 20-07-229-039-0000 | 6144 S STEWART AVE 5034 S MARSHFIELD AVE | Owned by City Owned by City | - | RS-3 | 20 ENGLEWOOD 20 NEW CITY | Unverified Unverified | - |
| 20-15-408-022-0000 | 6142 S VERNON AVE | Owned by City | - | RM-5 | 20 WOODLAWN | Verified | 7/30/1996 - |
| 20-15-105-011-0000 | 225 E 55TH PL | Owned by City | | RM-5 | 20 WASHINGTON PARK | Verified | 3/22/1991 - |
| 20-16-405-055-0000 | 37 W 59TH ST | Owned by City | _ | C1-2 | 20 WASHINGTON PARK | Verified | 12/21/2006 - |
| 20-09-316-002-0000 | 5305 S HALSTED ST | Owned by City | _ | C1-2 | 20 NEW CITY | Verified | 1/16/2002 - |
| 20-23-105-066-0000 | 6452 S INGLESIDE AVE | Owned by City | - | RT-4 | 20 WOODLAWN | Partially Verified | |
| 20-23-109-036-0000 | 6458 S UNIVERSITY AVE | Owned by City | - | RT-4 | 20 WOODLAWN | Partially Verified | _ |
| 20-23-101-008-0000 | 6311 S MARYLAND AVE | Owned by City | - | B3-3 | 20 WOODLAWN | Partially Verified | - |
| 20-23-101-031-0000 | 6340 S DREXEL AVE | Owned by City | - | RM-5 | 20 WOODLAWN | Partially Verified | - |
| 20-16-309-019-0000 | 605 W 60TH ST | Owned by City | - | RS-3 | 20 ENGLEWOOD | Partially Verified | - |
| 20-23-105-008-0000 | 6342 S INGLESIDE AVE | Owned by City | - | RT-4 | 20 WOODLAWN | Partially Verified | |
| 20-23-204-003-0000 | 6402 S BLACKSTONE AVE | Owned by City | - | PD 894 | 20 WOODLAWN | Verified | 10/22/1979 - |
| 20-14-316-028-0000 | 1022 E 63RD ST | Owned by City | - | PD 723 | 20 WOODLAWN | Partially Verified | - |
| 20-14-316-031-0000 | 6208 S GREENWOOD AVE | Owned by City | - | RM-5 | 20 WOODLAWN | Partially Verified | - |
| 20-21-114-030-0000 | 6440 S STEWART AVE | Owned by City | - | RT-4 | 20 ENGLEWOOD | Partially Verified | - |
| 20-21-113-007-0000 | 6419 S NORMAL BLVD | Owned by City | - | RT-4 | 20 ENGLEWOOD | Partially Verified | |
| 20-21-113-006-0000 | 6417 S NORMAL BLVD | Owned by City | - | RT-4 | 20 ENGLEWOOD | Partially Verified | - |
| 20-21-111-006-0000 | 6402 S PARNELL AVE | Owned by City | - | RT-4 | 20 ENGLEWOOD | Partially Verified | |
| 20-08-116-014-0000 | 4941 S ASHLAND AVE | Owned by City | - | B3-2 | 20 NEW CITY | Verified | 2/18/2004 - |
| 20-16-313-028-0000 | 526 W 61ST ST | Owned by City | - | RS-3 | 20 ENGLEWOOD | Partially Verified | 7/24/4070 |
| 20-14-308-036-0000 20-23-211-046-0000 | 6156 S INGLESIDE AVE 6550 S KIMBARK AVE | Owned by City | - | RM-5 RS-2 | 20 WOODLAWN 20 WOODLAWN | Verified Verified | 7/31/1978 - |
| | | Owned by City | - | RS-3 | | Verified | 4/13/2001 - 7/31/1992 - |
| 20-09-309-045-0000 20-22-227-020-0000 | 5252 S UNION AVE 532 E 67TH ST | Owned by City Owned by City | - | RT-4 | 20 NEW CITY 20 WOODLAWN | Verified | 9/19/2000 - |
| 20-23-105-027-0000 | 6431 S INGLESIDE AVE | Owned by City | - | RT-4 | 20 WOODLAWN | Unverified | 5/15/2000 - |
| 20-23-105-019-0000 | 6411 S INGLESIDE AVE | Owned by City | | RT-4 | 20 WOODLAWN | Unverified | |
| 20-23-104-055-0000 | 6408 S INGLESIDE AVE | Owned by City | _ | RT-4 | 20 WOODLAWN | Unverified | |
| 20-23-106-021-0000 | 6401 S ELLIS AVE | Owned by City | _ | RT-4 | 20 WOODLAWN | Unverified | _ |
| 20-23-109-026-0000 | 1115 E 64TH ST | Owned by City | _ | RT-4 | 20 WOODLAWN | Unverified | _ |
| 20-23-108-016-0000 | 6327 S WOODLAWN AVE | Owned by City | _ | B3-3 | 20 WOODLAWN | Unverified | _ |
| 20-23-108-008-0000 | 6320 S WOODLAWN AVE | Owned by City | - | PD 723 | 20 WOODLAWN | Unverified | _ |
| 20-08-204-037-0000 | 4844 S MAY ST | Owned by City | - | M2-2 | 20 NEW CITY | Verified | 2/19/2004 - |
| 20-16-411-026-0000 | 6022 S LA SALLE ST | Owned by City | - | RS-3 | 20 ENGLEWOOD | Unverified | - |
| 20-16-415-003-0000 | 6105 S STEWART AVE | Owned by City | - | RS-3 | 20 ENGLEWOOD | Unverified | - |
| 20-15-116-021-0000 | 5736 S PRAIRIE AVE | Owned by City | - | RM-5 | 20 WASHINGTON PARK | Unverified | - |
| 20-15-116-023-0000 | 5744 S PRAIRIE AVE | Owned by City | - | B3-3 | 20 WASHINGTON PARK | Unverified | - |
| 20-16-100-024-0000 | 5625 S HALSTED ST | Owned by City | - | C1-2 | 20 ENGLEWOOD | Unverified | |
| 20-16-101-037-0000 | 5651 S EMERALD AVE | Owned by City | - | RS-3 | 20 ENGLEWOOD | Unverified | |
| 20-16-121-017-0000 | 5800 S UNION AVE | Owned by City | - | RS-3 | 20 ENGLEWOOD | Unverified | - |
| 20-16-415-043-0000 | 334 W 61ST PL | Owned by City | - | RS-3 | 20 ENGLEWOOD | Unverified | - |
| 20-15-120-003-0000 | 5815 S WABASH AVE | Owned by City | - | RT-4 | 20 WASHINGTON PARK | Unverified | - |
| 20-15-122-022-0000 | 5804 S PRAIRIE AVE | Owned by City | - | B3-3 | 20 WASHINGTON PARK | Unverified | - |
| 20-15-122-024-0000 | 5810 S PRAIRIE AVE | Owned by City | - | RM-5 | 20 WASHINGTON PARK | Unverified | - |
| 20-15-314-075-0000 | 6141 S INDIANA AVE | Owned by City | - | RM-5 | 20 WASHINGTON PARK | Unverified | - |
| 20-15-316-017-0000 | 6231 S PRAIRIE AVE | Owned by City | - | RM-5 | 20 WASHINGTON PARK | Unverified | |
| 20-15-123-001-0000 | 301 E 58TH ST | Owned by City | - | B3-3 | 20 WASHINGTON PARK | Unverified | |
| 20-16-220-050-0000 | 5838 S LAFAYETTE AVE | Owned by City | - | RS-3 | 20 WASHINGTON PARK | Unverified | - |
| 20-15-402-013-0000 | 434 E 61ST ST | Owned by City | - | B2-1 | 20 WOODLAWN | Unverified | - |
| 20-16-221-047-0000 | 5825 S LAFAYETTE AVE | Owned by City | - | RS-3 | 20 WASHINGTON PARK | Unverified | |
| 20-15-405-029-0000 | 618 E 61ST ST | Owned by City | - | B2-1 | 20 WOODLAWN | Unverified | |
| 20-16-409-010-0000 | 333 W 60TH PL | Owned by City | - | RS-3 | 20 ENGLEWOOD | Unverified | |
| 20-16-100-019-0000 | 5605 S HALSTED ST | Owned by City | - | C2-2 RS-3 | 20 ENGLEWOOD | Unverified Unverified | - |
| 20-16-113-015-0000 20-08-125-040-0000 | 5737 S EMERALD AVE 1518 W 51ST ST | Owned by City | - | R3-3 B3-2 | 20 ENGLEWOOD 20 NEW CITY | Unverified | - |
| 20-08-123-040-0000 | 950 W GARFIELD BLVD | Owned by City Owned by City | - | RS-3 | 20 NEW CITY | Unverified | |
| 20-08-106-043-0000 | 4759 S THROOP ST | Owned by City | | RS-3 | 20 NEW CITY | Unverified | |
| 20-08-309-022-0000 | 5200 S LAFLIN ST | Owned by City | _ | RS-3 | 20 NEW CITY | Unverified | _ |
| 20-08-414-044-0000 | 5229 S GREEN ST | Owned by City | _ | RS-3 | 20 NEW CITY | Unverified | _ |
| 20-08-415-024-0000 | 5302 S MAY ST | Owned by City | | RS-3 | 20 NEW CITY | Unverified | _ |
| 20-08-131-045-0000 | 1200 W 51ST ST | Owned by City | - | B3-2 | 20 NEW CITY | Unverified | _ |
| 20-15-310-028-0000 | 6046 S CALUMET AVE | Owned by City | - | B2-1 | 20 WASHINGTON PARK | Unverified | - |
| 20-09-301-038-0000 | 5146 S UNION AVE | Owned by City | - | RS-3 | 20 NEW CITY | Unverified | - |
| 20-08-113-044-0000 | 4844 S THROOP ST | Owned by City | - | RS-3 | 20 NEW CITY | Unverified | |
| 20-08-319-009-0000 | 5421 S BISHOP ST | Owned by City | - | RS-3 | 20 NEW CITY | Unverified | - |
| 20-08-422-017-0000 | 829 W 53RD PL | Owned by City | - | RS-3 | 20 NEW CITY | Unverified | - |
| 20-15-106-015-0000 | 346 E 56TH ST | Owned by City | - | RM-5 | 20 WASHINGTON PARK | Unverified | - |
| 20-15-107-049-0000 | 5656 S WABASH AVE | Owned by City | - | RT-4 | 20 WASHINGTON PARK | Unverified | - |
| 20-08-401-028-0000 | 5108 S ABERDEEN ST | Owned by City | - | B3-2 | 20 NEW CITY | Unverified | - |
| 20-08-216-015-0000 | 5039 S ABERDEEN ST | Owned by City | - | RS-3 | 20 NEW CITY | Unverified | - |
| 20-08-116-026-0000 | 4916 S JUSTINE ST | Owned by City | - | RT-4 | 20 NEW CITY | Unverified | - |
| 20-09-316-017-0000 | 5343 S HALSTED ST | Owned by City | - | C1-2 | 20 NEW CITY | Unverified | - |
| 20-09-316-019-0000 | 5347 S HALSTED ST | Owned by City | - | C1-2 | 20 NEW CITY | Unverified | |
| 20-08-407-039-0000 | 5144 S HALSTED ST | Owned by City | - | B3-2 | 20 NEW CITY | Unverified | - |
| 20-08-129-026-0000 20-08-129-036-0000 | 5016 S THROOP ST 5044 S THROOP ST | Owned by City | - | RS-3 RS-3 | 20 NEW CITY 20 NEW CITY | Unverified Unverified | |
| 20-08-129-036-0000 | 5017 S THROOP ST | Owned by City Owned by City | _ | RS-3 | 20 NEW CITY 20 NEW CITY | Unverified | - |
| 20-08-130-024-0000 | 5014 S ELIZABETH ST | Owned by City | | RS-3 | 20 NEW CITY | Unverified | |
| 20-08-130-024-0000 | 1236 W 51ST ST | Owned by City | _ | B3-2 | 20 NEW CITY | Unverified | - |
| 20-15-305-004-0000 | 5905 S CALUMET AVE | Owned by City | _ | RM-5 | 20 WASHINGTON PARK | Unverified | - |
| 20-09-300-025-0000 | 5110 S EMERALD AVE | Owned by City | - | RS-3 | 20 NEW CITY | Unverified | - |
| 20-09-300-031-0000 | 5124 S EMERALD AVE | Owned by City | - | RS-3 | 20 NEW CITY | Unverified | - |
| 20-22-230-027-0000 | 6632 S EVANS AVE | Owned by City | - | RT-4 | 20 WOODLAWN | Unverified | - |
| 20-22-401-030-0000 | 6728 S RHODES AVE | Owned by City | - | RS-3 | 20 WOODLAWN | Verified | 7/5/2006 - |
| 20-22-215-024-0000 | 6434 S COTTAGE GROVE AVE | Owned by City | - | B3-3 | 20 WOODLAWN | Unverified | - |
| 20-22-229-042-0000 | 652 E 67TH ST | Owned by City | - | B3-2 | 20 WOODLAWN | Unverified | - |
| 20-15-317-031-0000 | 363 E 61ST ST | Owned by City | - | B1-2 | 20 WASHINGTON PARK | Unverified | - |
| 20 13 317 031 0000 | | Owned by City | - | RT-3.5 | 20 WASHINGTON PARK | Unverified | - |
| 20-15-317-002-0000 | 6119 S CALUMET AVE | | | RS-3 | 20 ENGLEWOOD | Unverified | |
| 20-15-317-002-0000 20-16-300-048-0000 | 716 W 60TH ST | Owned by City | | | | | |
| 20-15-317-002-0000 20-16-300-048-0000 20-21-116-035-0000 | 716 W 60TH ST 6544 S UNION AVE | Owned by City Owned by City | - | RT-4 | 20 ENGLEWOOD | Unverified | - |
| 20-15-317-002-0000 20-16-300-048-0000 20-21-116-035-0000 20-21-116-020-0000 | 716 W 60TH ST 6544 S UNION AVE 6547 S EMERALD AVE | Owned by City Owned by City Owned by City | - - | RT-4 RT-4 | 20 ENGLEWOOD 20 ENGLEWOOD | Unverified | - - |
| 20-15-317-002-0000 20-16-300-048-0000 20-21-116-035-0000 20-21-116-020-0000 20-21-119-005-0000 | 716 W 60TH ST 6544 S UNION AVE 6547 S EMERALD AVE 519 W 65TH ST | Owned by City Owned by City Owned by City Owned by City | - | RT-4 RT-4 RT-4 | 20 ENGLEWOOD 20 ENGLEWOOD 20 ENGLEWOOD | Unverified Unverified | |
| 20-15-317-002-0000 20-16-300-048-0000 20-21-116-035-0000 20-21-116-020-0000 20-21-119-005-0000 20-21-113-018-0000 | 716 W 60TH ST 6544 S UNION AVE 6547 S EMERALD AVE 519 W 65TH ST 6453 S NORMAL BLVD | Owned by City Owned by City Owned by City Owned by City Owned by City | - | RT-4 RT-4 RT-4 RT-4 | 20 ENGLEWOOD 20 ENGLEWOOD 20 ENGLEWOOD 20 ENGLEWOOD | Unverified Unverified Unverified | |
| 20-15-317-002-0000 20-16-300-048-0000 20-21-116-035-0000 20-21-116-020-0000 20-21-119-005-0000 20-21-113-018-0000 20-21-113-028-0000 | 716 W 60TH ST 6544 S UNION AVE 6547 S EMERALD AVE 519 W 65TH ST 6453 S NORMAL BLVD 6430 S EGGLESTON AVE | Owned by City Owned by City Owned by City Owned by City Owned by City Owned by City | - | RT-4 RT-4 RT-4 RT-4 RT-4 | 20 ENGLEWOOD 20 ENGLEWOOD 20 ENGLEWOOD 20 ENGLEWOOD 20 ENGLEWOOD | Unverified Unverified Unverified Unverified | · · · · · · · · · · · · · · · · · · · |
| 20-15-317-002-0000 20-16-300-048-0000 20-21-116-035-0000 20-21-116-020-0000 20-21-119-005-0000 20-21-113-018-0000 | 716 W 60TH ST 6544 S UNION AVE 6547 S EMERALD AVE 519 W 65TH ST 6453 S NORMAL BLVD | Owned by City Owned by City Owned by City Owned by City Owned by City | - | RT-4 RT-4 RT-4 RT-4 | 20 ENGLEWOOD 20 ENGLEWOOD 20 ENGLEWOOD 20 ENGLEWOOD | Unverified Unverified Unverified | |

| 20-21-106-024-0000 | 6338 S EGGLESTON AVE | Owned by City | - | RT-4 | 20 ENGLEWOOD | Unverified | |
|------------------------------------------|--------------------------------------------|--------------------------------|---|------------------|------------------------------------------|----------------------------------|------------------------------|
| 20-21-104-016-0000 | 6311 S PARNELL AVE | Owned by City | - | PD 280 | 20 ENGLEWOOD | Unverified | |
| 20-21-105-030-0000 | 6328 S NORMAL BLVD | Owned by City | - | RT-4 | 20 ENGLEWOOD | Unverified | |
| 20-16-325-003-0000 20-09-112-027-0000 | 547 W ENGLEWOOD AVE 707 W 50TH ST | Owned by City Owned by City | Y | RS-3 RS-3 | 20 ENGLEWOOD 20 NEW CITY | Unverified Partially Verified | |
| 20-22-203-009-0000 | 555 E 63RD ST | Owned by City | | B3-3 | 20 WOODLAWN | Verified | 10/9/2001 - |
| 20-08-430-029-0000 | 808 W GARFIELD BLVD | Owned by City | - | B3-2 | 20 NEW CITY | Verified | 10/9/1998 - |
| 20-23-211-043-0000 | 6554 S KIMBARK AVE | Owned by City | - | RS-2 | 20 WOODLAWN | | - |
| 20-23-220-008-0000 | 1427 E 65TH PL | Owned by City | - | RM-5 | 20 WOODLAWN | Partially Verified | |
| 20-23-213-032-0000 | 6414 S DORCHESTER AVE | Owned by City | - | RS-2 | 20 WOODLAWN | Partially Verified | |
| 20-14-317-022-0000 | 6228 S UNIVERSITY AVE | Owned by City | - | RM-5 | 20 WOODLAWN | Partially Verified | |
| 20-14-416-001-0000 | 1417 E 62ND PL | Owned by City | - | B3-3 | 20 WOODLAWN | Partially Verified | |
| 20-08-214-021-0000 | 1150 W 51ST ST | Owned by City | - | B3-2 | 20 NEW CITY | Verified | 2/19/2004 - |
| 20-23-105-059-0000 20-20-223-030-0000 | 6436 S ELLIS AVE 6542 S HALSTED ST | Owned by City Owned by City | - | RT-4 B3-2 | 20 WOODLAWN 20 ENGLEWOOD | Verified Partially Verified | 4/7/1995 - |
| 20-21-122-009-0000 | 412 W 66TH ST | Owned by City | _ | RT-4 | 20 ENGLEWOOD | Partially Verified | _ |
| 20-21-120-014-0000 | 534 W 65TH PL | Owned by City | - | RT-4 | 20 ENGLEWOOD | Partially Verified | _ |
| 20-21-122-008-0000 | 433 W 65TH PL | Owned by City | - | RT-4 | 20 ENGLEWOOD | Partially Verified | _ |
| 20-21-112-001-0000 | 6403 S PARNELL AVE | Owned by City | - | RT-4 | 20 ENGLEWOOD | Partially Verified | |
| 20-16-317-033-0000 | 6120 S STEWART AVE | Owned by City | - | RS-3 | 20 ENGLEWOOD | Partially Verified | |
| 20-08-404-046-0000 | 904 W 51ST PL | Owned by City | - | RS-3 | 20 NEW CITY | Verified | 3/5/1998 - |
| 20-14-408-012-0000 | 6157 S KIMBARK AVE | Owned by City | - | RM-5 | 20 WOODLAWN | Partially Verified | |
| 20-14-408-011-0000 | 6153 S KIMBARK AVE | Owned by City | - | RM-5 | 20 WOODLAWN | Partially Verified | 10/15/1006 |
| 20-08-409-030-0000 20-23-220-001-0000 | 5216 S ABERDEEN ST 1401 E 65TH PL | Owned by City Owned by City | - | RS-3 RM-5 | 20 NEW CITY 20 WOODLAWN | Verified Verified | 10/15/1996 - 10/25/1996 - |
| 20-15-124-016-0000 | 5800 S DR MARTIN LUTHER KING JR DR | Owned by City | - | RM-5 | 20 WASHINGTON PARK | Verified | 1/12/1995 - |
| 20-16-210-038-0000 | 5756 S WELLS ST | Owned by City | _ | RS-3 | 20 ENGLEWOOD | Verified | 9/5/1979 - |
| 20-22-204-020-0000 | 6351 S ST LAWRENCE AVE | Owned by City | - | RT-4 | 20 WOODLAWN | Unverified | |
| 20-22-406-003-0000 | 6707 S EVANS AVE | Owned by City | - | RS-3 | 20 WOODLAWN | Unverified | _ |
| 20-23-213-002-0000 | 6407 S KENWOOD AVE | Owned by City | - | PD 456 | 20 WOODLAWN | Unverified | |
| 20-23-106-015-0000 | 6347 S ELLIS AVE | Owned by City | - | RT-4 | 20 WOODLAWN | Unverified | |
| 20-23-101-029-0000 | 6336 S DREXEL AVE | Owned by City | - | RM-5 | 20 WOODLAWN | Unverified | |
| 20-23-105-007-0000 | 6331 S INGLESIDE AVE | Owned by City | - | RT-4 | 20 WOODLAWN | Unverified | |
| 20-23-113-031-0000 | 6542 S DREXEL AVE | Owned by City | - | RT-4 | 20 WOODLAWN | Unverified | |
| 20-14-316-029-0000 | 1028 E 63RD ST | Owned by City | - | PD 723 | 20 WOODLAWN | Unverified | |
| 20-14-317-032-0000 20-14-317-026-0000 | 1106 E 63RD ST 1126 E 63RD ST | Owned by City | - | PD 723 PD 723 | 20 WOODLAWN 20 WOODLAWN | Unverified | |
| 20-14-317-020-0000 | 6241 S GREENWOOD AVE | Owned by City Owned by City | - | RM-5 | 20 WOODLAWN | Unverified Unverified | |
| 20-22-204-001-0000 | 601 E 63RD ST | Owned by City | _ | B3-3 | 20 WOODLAWN | Unverified | _ |
| 20-15-420-030-0000 | 616 E 63RD ST | Owned by City | - | B3-3 | 20 WOODLAWN | Unverified | _ |
| 20-16-412-010-0000 | 6029 S LA SALLE ST | Owned by City | - | RS-3 | 20 ENGLEWOOD | Unverified | _ |
| 20-16-415-005-0000 | 6109 S STEWART AVE | Owned by City | - | RS-3 | 20 ENGLEWOOD | Unverified | |
| 20-15-116-002-0000 | 5709 S INDIANA AVE | Owned by City | - | RM-5 | 20 WASHINGTON PARK | Unverified | |
| 20-16-212-021-0000 | 5728 S LA SALLE ST | Owned by City | - | RS-3 | 20 ENGLEWOOD | Unverified | |
| 20-16-100-025-0000 | 5627 S HALSTED ST | Owned by City | - | C1-2 | 20 ENGLEWOOD | Unverified | |
| 20-16-100-070-0000 | 5652 S EMERALD AVE | Owned by City | - | RS-3 | 20 ENGLEWOOD | Unverified | |
| 20-16-101-063-0000 | 5630 S UNION AVE | Owned by City | - | RS-3 | 20 ENGLEWOOD | Unverified | |
| 20-16-121-038-0000 | 712 W 59TH ST | Owned by City | - | RS-3 M1-2 | 20 ENGLEWOOD | Unverified | |
| 20-16-123-001-0000 20-16-200-006-0000 | 5801 S LOWE AVE 5525 S STEWART AVE | Owned by City Owned by City | - | RS-3 | 20 ENGLEWOOD 20 ENGLEWOOD | Unverified Unverified | |
| 20-15-117-022-0000 | 5746 S CALUMET AVE | Owned by City | - | B3-3 | 20 WASHINGTON PARK | Unverified | |
| 20-16-415-020-0000 | 327 W 61ST ST | Owned by City | - | RS-3 | 20 ENGLEWOOD | | _ |
| 20-15-121-018-0000 | 5812 S INDIANA AVE | Owned by City | - | RM-5 | 20 WASHINGTON PARK | Unverified | |
| 20-15-123-020-0000 | 5850 S CALUMET AVE | Owned by City | - | RM-5 | 20 WASHINGTON PARK | Unverified | |
| 20-15-123-021-0000 | 5809 S PRAIRIE AVE | Owned by City | - | B3-3 | 20 WASHINGTON PARK | Unverified | |
| 20-16-112-009-0000 | 5731 S HALSTED ST | Owned by City | - | C1-2 | 20 ENGLEWOOD | Unverified | |
| 20-16-405-032-0000 | 37 W 59TH ST | Owned by City | - | C1-2 | 20 WASHINGTON PARK | Unverified | |
| 20-16-409-009-0000 | 335 W 60TH PL | Owned by City | - | RS-3 | 20 ENGLEWOOD | Unverified | 2/5/2002 |
| 20-16-414-024-0000 20-08-123-028-0000 | 6004 S STATE ST 1238 W 50TH ST | Owned by City Owned by City | - | C1-2 RS-3 | 20 WASHINGTON PARK 20 NEW CITY | Verified Unverified | 2/5/2002 - |
| 20-16-212-004-0000 | 5713 S WENTWORTH AVE | Owned by City | - | C1-1 | 20 ENGLEWOOD | Partially Verified | |
| 20-08-122-011-0000 | 4959 S LOOMIS BLVD | Owned by City | - | RT-4 | 20 NEW CITY | Unverified | _ |
| 20-08-429-008-0000 | 927 W 54TH PL | Owned by City | - | RS-3 | 20 NEW CITY | Unverified | |
| 20-15-111-022-0000 | 5656 S CALUMET AVE | Owned by City | - | RM-5 | 20 WASHINGTON PARK | Unverified | |
| 20-15-112-001-0000 | 5601 S CALUMET AVE | Owned by City | - | RM-5 | 20 WASHINGTON PARK | Unverified | |
| 20-08-104-044-0000 | 4758 S ADA ST | Owned by City | - | RS-3 | 20 NEW CITY | Unverified | |
| 20-08-309-027-0000 | 5212 S LAFLIN ST | Owned by City | - | RS-3 | 20 NEW CITY | Unverified | |
| 20-15-310-021-0000 20-15-101-006-0000 | 6020 S CALUMET AVE | Owned by City | - | RM-5 | 20 WASHINGTON PARK 20 WASHINGTON PARK | Unverified | |
| 20-08-421-059-0000 | 5551 S WABASH AVE 917 W 53RD PL | Owned by City Owned by City | - | RT-4 RS-3 | 20 NEW CITY | Unverified Unverified | |
| 20-08-214-014-0000 | 5037 S RACINE AVE | Owned by City | _ | RS-3 | 20 NEW CITY | Unverified | |
| 20-08-128-011-0000 | 5027 S LOOMIS BLVD | Owned by City | - | RS-3 | 20 NEW CITY | Unverified | |
| 20-08-128-013-0000 | 5033 S LOOMIS BLVD | Owned by City | - | RS-3 | 20 NEW CITY | Unverified | |
| 20-08-128-031-0000 | 5024 S ADA ST | Owned by City | - | RS-3 | 20 NEW CITY | Unverified | |
| 20-08-426-022-0000 | 5418 S MORGAN ST | Owned by City | - | RS-3 | 20 NEW CITY | Unverified | - |
| 20-08-426-024-0000 | 5422 S MORGAN ST | Owned by City | - | RS-3 | 20 NEW CITY | Unverified | |
| 20-08-219-027-0000 | 836 W 50TH PL | Owned by City | - | RS-3 | 20 NEW CITY | Onvermen | |
| 20-08-402-037-0000 20-08-402-045-0000 | 5138 S CARPENTER ST 5158 S CARPENTER ST | Owned by City | - | RS-3 RS-3 | 20 NEW CITY 20 NEW CITY | Unverified Unverified | - |
| 20-08-117-009-0000 | 4931 S JUSTINE ST | Owned by City Owned by City | - | RT-4 | 20 NEW CITY | Unverified | |
| 20-08-118-012-0000 | 1432 W 49TH PL | Owned by City | _ | RT-4 | 20 NEW CITY | Unverified | _ |
| 20-09-316-018-0000 | 5345 S HALSTED ST | Owned by City | - | C1-2 | 20 NEW CITY | Unverified | |
| 20-08-129-022-0000 | 5008 S THROOP ST | Owned by City | - | RS-3 | 20 NEW CITY | Unverified | |
| 20-08-129-024-0000 | 5012 S THROOP ST | Owned by City | - | RS-3 | 20 NEW CITY | Unverified | |
| 20-15-300-009-0000 | 5939 S STATE ST | Owned by City | - | B1-2 | 20 WASHINGTON PARK | Onvermen | - |
| 20-15-300-014-0000 | 5916 S WABASH AVE | Owned by City | - | RT-4 | 20 WASHINGTON PARK | Unverified | - |
| 20-15-301-010-0000 | 5908 S MICHIGAN AVE | Owned by City | - | RM-5 | 20 WASHINGTON PARK | Unverified | - |
| 20-08-129-032-0000 20-08-303-008-0000 | 5034 S THROOP ST 1409 W 51ST ST | Owned by City Owned by City | - | RS-3 B3-2 | 20 NEW CITY 20 NEW CITY | Unverified Unverified | |
| 20-08-305-033-0000 | 1409 W 5151 ST 5140 S THROOP ST | Owned by City Owned by City | _ | B3-2 RT-4 | 20 NEW CITY 20 NEW CITY | Unverified | |
| 20-08-129-039-0000 | 1320 W 51ST ST | Owned by City | - | B3-2 | 20 NEW CITY | Unverified | |
| 20-08-130-005-0000 | 5013 S THROOP ST | Owned by City | - | RS-3 | 20 NEW CITY | Unverified | - |
| 20-08-130-019-0000 | 5000 S ELIZABETH ST | Owned by City | - | RS-3 | 20 NEW CITY | Unverified | - |
| 20-09-324-035-0000 | 5404 S UNION AVE | Owned by City | - | RS-3 | 20 NEW CITY | Unverified | |
| 20-09-300-010-0000 | 5127 S HALSTED ST | Owned by City | - | C1-2 | 20 NEW CITY | Unverified | - |
| 20-09-300-018-0000 | 5149 S HALSTED ST | Owned by City | - | C1-2 | 20 NEW CITY | Unverified | - |
| 20-15-109-052-0000 | 5648 S INDIANA AVE | Owned by City | - | RM-5 | 20 WASHINGTON PARK | Unverified | - |
| 20-22-230-035-0000 | 702 E 67TH ST | Owned by City | - | RT-4 | 20 WOODLAWN | Unverified | - |
| 20-22-402-017-0000 20-23-213-047-0000 | 6749 S RHODES AVE 6506 S DORCHESTER AVE | Owned by City Owned by City | - | RS-3 RS-2 | 20 WOODLAWN 20 WOODLAWN | Unverified Unverified | - - |
| 20-23-213-047-0000 | 6342 S LANGLEY AVE | Owned by City | _ | RT-4 | 20 WOODLAWN | Unverified | |
| 20-22-203-032-0000 | | | | | | | |
| 20-22-203-032-0000 | 0342 3 DANGLET AVE | | | | | | |

| 20-23-110-013-0000 | 6439 S UNIVERSITY AVE | Owned by City | - | RT-4 | 20 WOODLAWN | Unverified | - |
|----------------------------------------------------------------------------------------------------------------------------------------------------------------------------------------------------------------------------------------------------------------------------------------------------------------------------------------------------------------------------------------------------------------------------------------------------------------------------------------------------------------------------------------------------------------------------------------------------------------------------------------------------------------------------------------------------------------------------------------------------------------------------------------------------------------------------------------------------------------------------------------------------------------------------------------------------------------------------------------------------------------------------------------------------------------------------------------------------------------------------------------------------------------------------------------------------------------------------------------------------------------------------------------------------------------------------------------------------------------------------------------------------------------------------------------------------------------|-------------------------------------------------------------------------------------------------------------------------------------------------------------------------------------------------------------------------------------------------------------------------------------------------------------------------------------------------------------------------------------------------------------------------------------------------------------------------------------------------------------------------------------------------------------------------------------------------------------------------------------------------------------------------------------------------------------------------------------------------------------------------------------------------------------------------------------------------------------------------------------------------------------------------------------------------------------------------------------------------------------------------------------------------------------------------------------------------------------------------------------------------------------------------------------------------------------------------------------------------------------------------------------------------------------------------------------------------------------------------------------------------------------------------------------------------------------------------------------------------------------------------------------------------------------------------------------------------------------------------------------------------------------------------------------------------------------------------------------------------------------------------------------------------------------------------------------------------------------------------------------------------------------------------------------------------------------------------------------------------------------------------------------------------------------------------------------------------------------------------------|-------------------------------------------------------------------------------------------------------------------------------------------------------------------------------------------------------------------------------------------------------------------------------------------------------------------------------------------------------------------------------------------------------------------------------------------------------------------------------------------------------------------------------------------------------------------------------------------------------------------------------------------------------------------------------------------------------------------------------------------------------------------------------------------------------------------------------------------------------------------------------------------------------------------------------------------------------------------------------------------------------------------------------------------------------------------------------------------------------------------------------------------------------------------------------------------------------------------------------------------------------------------------------------------------------------------------------------------------------------------------------------------------------------------------------------------------------------------------------------------------------------------------------------------------------------------------------------------------------------------------------------------------------------------------------------------------------------------------------------------------------------------------------------------------------------------------------------|-----------------------|------------------------------------------------------------------------------------------------------------------------------------------------------------------------------------------------------------------------------------------------------------------------------------------------------------------------------------------------------------------------------------------------------------------------------------------------------------------------------------------------------------------------------------------------------------------------------------------------------------------------------------------------------------------------------------------------------------------------------------------------------------------------------------------------------------------------------------------------------------------------------------------------------------------------------------------------------------------------------------------------------------------------------------------------------------------------------------------------------------------------------------------------------------------------------------------------------------------------------|--------------------------------------------------------------------------------------------------------------------------------------------------------------------------------------------------------------------------------------------------------------------------------------------------------------------------------------------------------------------------------------------------------------------------------------------------------------------------------------------------------------------------------------------------------------------------------------------------------------------------------------------------------------------------------------------------------------------------------------------------------------------------------------------------------------------------------------------------------------------------------------------------------------------------------------------------------------------------------------------------------------------------------------------------------------------------------------------------------------------------------------------------------------------------------------------------------------------------------------------------------------------------------------------------------------------------------------------------------------------------------------------------------------------------------------------------------------------------------------------------------------------------------------------------------------------------------------------------------------------------------------------------------------------------------------------------------------------------------------------------------------------------------------------------------------------------------------------------------------------------------------------------------------------------------------------------------------------------------------------------------------------------------------------------------------------------------------------------------------------------------|------------------------------------------------------------------------------------------------------------------------------------------------------------------------------------------------------------------------------------------------------------------------------------------------------------------------------------------------------------------------------------------------------------------------------------------------------------------------------------------------------------------------------------------------------------------------------------------------------------------------------------------------------------------------------------------------------------------------------------------------------------------------------------------------------------------------------------------------------------------------------------------------|------------------------|
| 20-21-204-034-0000 | 6216 S STEWART AVE | Owned by City | - | RS-3 | 20 ENGLEWOOD | Unverified | |
| 20-21-208-012-0000 | 6500 S HARVARD AVE | Owned by City | - | RT-4 | 20 ENGLEWOOD | Unverified | |
| 20-22-213-035-0000 20-15-117-027-0000 | 640 E 65TH ST 340 E 58TH ST | Owned by City | - | RT-4 B3-3 | 20 WOODLAWN 20 WASHINGTON PARK | Unverified Unverified | - |
| | | Owned by City | - | RS-3 | | | 4/20/2005 |
| 20-16-218-039-0000 20-14-309-002-0000 | 5766 S LA SALLE ST 6107 S INGLESIDE AVE | Owned by City Owned by City | - | RM-5 | 20 ENGLEWOOD 20 WOODLAWN | Verified Unverified | 4/20/2005 - |
| 20-14-318-019-0000 | 6212 S WOODLAWN AVE | Owned by City | _ | RM-5 | 20 WOODLAWN | Unverified | _ |
| 20-15-312-032-0000 | 6148 S STATE ST | Owned by City | | M1-2 | 20 GREATER GRAND CROSSING | Unverified | _ |
| 20-15-312-007-0000 | 6133 S STATE ST | Owned by City | - | M1-2 | 20 WASHINGTON PARK | Unverified | _ |
| 20-22-227-021-0000 | 536 E 67TH ST | Owned by City | - | RT-4 | 20 WOODLAWN | Verified | 6/12/2002 - |
| 20-16-300-076-0000 | 5920 S UNION AVE | Owned by City | - | RS-3 | 20 ENGLEWOOD | Unverified | |
| 20-16-302-035-0000 | 617 W 59TH ST | Owned by City | - | M1-2 | 20 ENGLEWOOD | Unverified | - |
| 20-21-116-012-0000 | 6523 S EMERALD AVE | Owned by City | - | RT-4 | 20 ENGLEWOOD | Unverified | - |
| 20-21-113-016-0000 | 6447 S NORMAL BLVD | Owned by City | - | RT-4 | 20 ENGLEWOOD | Unverified | - |
| 20-21-113-015-0000 | 6447 S NORMAL BLVD | Owned by City | - | RT-4 | 20 ENGLEWOOD | Unverified | - |
| 20-16-320-018-0000 | 426 W 62ND ST | Owned by City | - | RS-3 | 20 ENGLEWOOD | Unverified | |
| 20-16-313-023-0000 | 542 W 61ST ST | Owned by City | - | RS-3 | 20 ENGLEWOOD | Unverified | - |
| 20-16-220-035-0000 | 5760 S LAFAYETTE AVE | Owned by City | Υ | RS-3 RS-3 | 20 WASHINGTON PARK | Unverified | 3/5/2002 - |
| 20-08-420-008-0000 20-16-325-016-0000 | 835 W 53RD ST 501 W ENGLEWOOD AVE | Owned by City Owned by City | - | RS-3 | 20 NEW CITY 20 ENGLEWOOD | Verified Verified | 12/5/1999 - |
| 20-09-308-022-0000 | 5204 S EMERALD AVE | Owned by City | - | RS-3 | 20 NEW CITY | Verified | 2/20/1991 - |
| 20-23-115-030-0000 | 6532 S ELLIS AVE | Owned by City | _ | RT-4 | 20 WOODLAWN | Partially Verified | |
| 20-23-111-008-0000 | 6449 S MINERVA AVE | Owned by City | - | RT-4 | 20 WOODLAWN | Partially Verified | _ |
| 20-23-110-038-0000 | 6458 S UNIVERSITY AVE | Owned by City | - | RT-4 | 20 WOODLAWN | Partially Verified | - |
| 20-23-111-007-0000 | 6447 S MINERVA AVE | Owned by City | - | RT-4 | 20 WOODLAWN | Partially Verified | |
| 20-23-105-011-0000 | 6351 S INGLESIDE AVE | Owned by City | - | RT-4 | 20 WOODLAWN | Partially Verified | - |
| 20-23-100-009-0000 | 6326 S MARYLAND AVE | Owned by City | - | B3-3 | 20 WOODLAWN | Partially Verified | - |
| 20-14-316-008-0000 | 6241 S ELLIS AVE | Owned by City | - | RM-5 | 20 WOODLAWN | Partially Verified | - |
| 20-14-317-024-0000 | 6240 S UNIVERSITY AVE | Owned by City | - | PD 723 | 20 WOODLAWN | Partially Verified | - |
| 20-14-315-019-0000 | 6220 S ELLIS AVE | Owned by City | - | PD 1182 | 20 WOODLAWN | Partially Verified | |
| 20-14-316-019-0000 | 6218 S GREENWOOD AVE | Owned by City | - | RM-5 | 20 WOODLAWN | Partially Verified | |
| 20-22-220-026-0000 | 6518 S CHAMPLAIN AVE | Owned by City | - | RT-4 | 20 WOODLAWN | Verified | 6/21/1995 - |
| 20-16-100-056-0000 | 5618 S EMERALD AVE | Owned by City | - | RS-3 | 20 ENGLEWOOD | Unverified | |
| 20-22-405-023-0000 | 6708 S EVANS AVE | Owned by City | - | RS-3 | 20 WOODLAWN 20 WOODLAWN | Unverified | - |
| 20-22-220-008-0000 20-20-223-033-0000 | 6525 S ST LAWRENCE AVE 6555 S HALSTED ST | Owned by City Owned by City | - | RT-4 B3-2 | 20 WOODLAWN 20 ENGLEWOOD | Unverified Partially Verified | |
| 20-28-311-047-0000 | 5256 S LOOMIS BLVD | Owned by City | | B1-2 | 20 NEW CITY | Verified | 5/17/1996 - |
| 20-21-105-041-0000 | 410 W 64TH ST | Owned by City | _ | RT-4 | 20 ENGLEWOOD | Partially Verified | 3/17/1330 |
| 20-21-104-002-0000 | 603 W 63RD ST | Owned by City | _ | B3-3 | 20 ENGLEWOOD | Partially Verified | _ |
| 20-09-316-005-0000 | 5311 S HALSTED ST | Owned by City | - | C1-2 | 20 NEW CITY | Verified | 2/5/2002 - |
| 20-16-316-025-0000 | 524 W 61ST PL | Owned by City | - | RS-3 | 20 ENGLEWOOD | Partially Verified | - |
| 20-16-317-010-0000 | 427 W 61ST ST | Owned by City | - | RS-3 | 20 ENGLEWOOD | Partially Verified | |
| 20-16-317-028-0000 | 6100 S STEWART AVE | Owned by City | - | RS-3 | 20 ENGLEWOOD | Partially Verified | |
| 20-21-208-006-0000 | 6527 S STEWART AVE | Owned by City | - | RT-4 | 20 ENGLEWOOD | Verified | 11/17/1998 - |
| 20-08-125-005-0000 | 5009 S JUSTINE ST | Owned by City | - | RT-4 | 20 NEW CITY | Verified | 6/26/2002 - |
| 20-15-111-009-0000 | 5645 S PRAIRIE AVE | Owned by City | - | RM-5 | 20 WASHINGTON PARK | Verified | 8/7/2000 - |
| 20-21-204-029-0000 | 6206 S STEWART AVE | Owned by City | - | RS-3 | 20 ENGLEWOOD | Verified | 9/27/1994 - |
| 20-08-407-014-0000 | 821 W 51ST PL | Owned by City | - | RS-3 | 20 NEW CITY | Verified | 2/5/2002 - |
| | | | | | | | |
| 20-15-124-015-0000 | 5800 S DR MARTIN LUTHER KING JR DR | Owned by City | - | RM-5 | 20 WASHINGTON PARK | Verified | 1/12/1995 - |
| 20-08-221-013-0000 | 825 W 50TH PL | Owned by City | - | RS-3 | 20 NEW CITY | Verified | 2/25/2000 - |
| 20-08-221-013-0000 20-15-422-027-0000 | 825 W 50TH PL 700 E 63RD ST | Owned by City Owned by City | - - - | RS-3 B3-3 | 20 NEW CITY 20 WOODLAWN | Verified Verified | |
| 20-08-221-013-0000 20-15-422-027-0000 20-23-220-003-0000 | 825 W 50TH PL 700 E 63RD ST 1403 E 65TH PL | Owned by City Owned by City Owned by City | - | RS-3 B3-3 RM-5 | 20 NEW CITY 20 WOODLAWN 20 WOODLAWN | Verified Verified Unverified | 2/25/2000 - |
| 20-08-221-013-0000 20-15-422-027-0000 20-23-220-003-0000 20-23-212-016-0000 | 825 W 50TH PL 700 E 63RD ST 1403 E 65TH PL 6447 S KIMBARK AVE | Owned by City Owned by City Owned by City Owned by City | | RS-3 B3-3 RM-5 RS-2 | 20 NEW CITY 20 WOODLAWN 20 WOODLAWN 20 WOODLAWN | Verified Verified Unverified Unverified | 2/25/2000 - |
| 20-08-221-013-0000 20-15-422-027-0000 20-23-220-003-0000 20-23-212-016-0000 20-23-102-008-0000 | 825 W 50TH PL 700 E 63RD ST 1403 E 65TH PL 6447 S KIMBARK AVE 6441 S COTTAGE GROVE AVE | Owned by City Owned by City Owned by City Owned by City Owned by City | - | RS-3 B3-3 RM-5 RS-2 B3-2 | 20 NEW CITY 20 WOODLAWN 20 WOODLAWN 20 WOODLAWN 20 WOODLAWN | Verified Verified Unverified Unverified Unverified | 2/25/2000 - |
| 20-08-221-013-0000 20-15-422-027-0000 20-23-220-003-0000 20-23-212-016-0000 20-23-102-008-0000 20-23-106-043-0000 | 825 W SOTH PL 700 E 63RD ST 1403 E 65TH PL 6447 S KIMBARK AVE 6441 S COTTAGE GROVE AVE 6328 S GREENWOOD AVE | Owned by City Owned by City Owned by City Owned by City Owned by City Owned by City | - - - | RS-3 B3-3 RM-5 RS-2 B3-2 RT-4 | 20 NEW CITY 20 WOODLAWN 20 WOODLAWN 20 WOODLAWN 20 WOODLAWN 20 WOODLAWN | Verified Verified Unverified Unverified Unverified Unverified | 2/25/2000 - |
| 20-08-221-013-0000 20-15-422-027-0000 20-23-220-003-0000 20-23-212-016-0000 20-23-102-008-0000 | 825 W 50TH PL 700 E 63RD ST 1403 E 65TH PL 6447 S KIMBARK AVE 6441 S COTTAGE GROVE AVE | Owned by City Owned by City Owned by City Owned by City Owned by City Owned by City Owned by City | - - - | RS-3 B3-3 RM-5 RS-2 B3-2 | 20 NEW CITY 20 WOODLAWN 20 WOODLAWN 20 WOODLAWN 20 WOODLAWN | Verified Verified Unverified Unverified Unverified | 2/25/2000 - |
| 20-08-221-013-0000 20-15-422-027-0000 20-23-220-003-0000 20-23-212-016-0000 20-23-102-008-0000 20-23-106-043-0000 20-23-108-014-0000 | 825 W SOTH PL 700 E 63RD ST 1403 E 65TH PL 6447 S KIMBARK AVE 6441 S COTTAGE GROVE AVE 6328 S GREENWOOD AVE 6328 S WOODLAWN AVE | Owned by City Owned by City Owned by City Owned by City Owned by City Owned by City | - - - | RS-3 B3-3 RM-5 RS-2 B3-2 RT-4 PD 723 | 20 NEW CITY 20 WOODLAWN | Verified Verified Unverified Unverified Unverified Unverified Unverified | 2/25/2000 - |
| 20-08-221-013-0000 20-15-422-027-0000 20-23-220-003-0000 20-23-120-016-0000 20-23-102-008-0000 20-23-106-043-0000 20-23-108-014-0000 20-23-108-014-0000 | 825 W SOTH PL 700 E 63RD ST 1403 E 65TH PL 6447 S KIMBARK AVE 6441 S COTTAGE GROVE AVE 6328 S GREENWOOD AVE 6328 S WOODLAWN AVE 6315 S DREXEL AVE | Owned by City | - - - - | RS-3 B3-3 RM-5 RS-2 B3-2 RT-4 PD 723 B1-3 | 20 NEW CITY 20 WOODLAWN | Verified Verified Unverified | 2/25/2000 - |
| 20-08-221-013-0000 20-15-422-027-0000 20-23-220-003-0000 20-23-212-016-0000 20-23-102-008-0000 20-23-106-043-0000 20-23-108-014-0000 20-23-104-003-0000 20-23-101-039-0000 | 825 W 50TH PL 700 E 63RD ST 1403 E 65TH PL 6447 S KIMBARK AVE 6441 S COTTAGE GROVE AVE 6328 S GREENWOOD AVE 6328 S WOODLAWN AVE 6315 S DREXEL AVE 835 E 63RD ST | Owned by City Owned by City | - - - - - | RS-3 B3-3 RM-5 RS-2 B3-2 RT-4 PD 723 B1-3 B3-3 | 20 NEW CITY 20 WOODLAWN | Verified Verified Unverified | 2/25/2000 - |
| 20-08-221-013-0000 20-15-422-027-0000 20-23-220-003-0000 20-23-212-016-0000 20-23-102-008-0000 20-23-108-014-0000 20-23-104-003-0000 20-23-104-003-0000 20-23-106-038-0000 20-23-107-009-0000 20-14-318-015-0000 20-14-317-009-0000 | 825 W 50TH PL 700 E 63RD ST 1403 E 65TH PL 6447 S KIMBARK AVE 6441 S COTTAGE GROVE AVE 6328 S GREENWOOD AVE 6328 S GREENWO AVE 6328 S WOODLAWN AVE 6315 S DREXEL AVE 835 E 63RD ST 6300 S GREENWOOD AVE 1154 E 63RD ST 6239 S GREENWOOD AVE | Owned by City | - - - - - | RS-3 B3-3 RM-5 RS-2 B3-2 RT-4 PD 723 B1-3 B3-3 PD 723 PD 723 RM-5 | 20 NEW CITY 20 WOODLAWN | Verified Verified Unverified | 2/25/2000 - |
| 20-08-221-013-0000 20-15-422-027-0000 20-23-20-003-0000 20-23-212-016-0000 20-23-102-008-0000 20-23-106-043-0000 20-23-108-014-0000 20-23-104-003-0000 20-23-104-003-0000 20-23-106-038-0000 20-14-318-015-0000 20-14-318-015-0000 20-14-412-009-0000 | 825 W SOTH PL 700 E 63RD ST 1403 E 65TH PL 6447 S KIMBARK AVE 6441 S COTTAGE GROVE AVE 6328 S GREENWOOD AVE 6328 S WOODLAWN AVE 6315 S DREXEL AVE 835 E 63RD ST 6300 S GREENWOOD AVE 1154 E 63RD ST 6239 S GREENWOOD AVE | Owned by City | - - - - - | RS-3 B3-3 RM-5 RS-2 B3-2 RT-4 PD 723 B1-3 B3-3 PD 723 PD 723 RM-5 RM-5 | 20 NEW CITY 20 WOODLAWN | Verified Verified Unverified | 2/25/2000 - |
| 20-08-221-013-0000 20-15-422-027-0000 20-23-210-003-0000 20-23-102-008-0000 20-23-106-043-0000 20-23-106-043-0000 20-23-104-003-0000 20-23-104-003-0000 20-23-104-039-0000 20-14-318-015-0000 20-14-317-009-0000 20-14-317-009-0000 20-14-414-037-0000 | 825 W SOTH PL 700 E 63RD ST 1403 E 65TH PL 6447 S KIMBARK AVE 6441 S COTTAGE GROVE AVE 6328 S GREENWOOD AVE 6328 S WOODLAWN AVE 6315 S DREXEL AVE 835 E 63RD ST 6300 S GREENWOOD AVE 1154 E 63RD ST 6239 S GREENWOOD AVE 6236 S KIMBARK AVE 6066 S STATE ST | Owned by City | - - - - - | RS-3 B3-3 RM-5 RS-2 B3-2 RT-4 PD 723 B1-3 B3-3 PD 723 PD 723 RM-5 RM-5 C1-2 | 20 NEW CITY 20 WOODLAWN 20 WASHINGTON PARK | Verified Verified Verified Unverified | 2/25/2000 - |
| 20-08-221-013-0000 20-15-422-027-0000 20-23-220-003-0000 20-23-212-016-0000 20-23-102-008-0000 20-23-108-014-0000 20-23-104-003-0000 20-23-104-003-0000 20-23-106-038-0000 20-14-318-015-0000 20-14-317-009-0000 20-14-412-020-0000 20-16-414-037-0000 20-16-414-004-0000 | 825 W 50TH PL 700 E 63RD ST 1403 E 65TH PL 6447 S KIMBARK AVE 6441 S COTTAGE GROVE AVE 6328 S GREENWOOD AVE 6328 S GREENWOOD AVE 6315 S DREXEL AVE 833 E 63RD ST 6300 S GREENWOOD AVE 1154 E 63RD ST 6239 S GREENWOOD AVE 6236 S KIMBARK AVE 6066 S STATE ST 6107 S STEWART AVE | Owned by City | - - - - - | RS-3 B3-3 RM-5 RS-2 B3-2 RT-4 PD 723 B1-3 B3-3 PD 723 PD 723 PD 723 RM-5 RM-5 C1-2 RS-3 | 20 NEW CITY 20 WOODLAWN | Verified Verified Unverified | 2/25/2000 - |
| 20-08-221-013-0000 20-15-422-027-0000 20-23-20-003-0000 20-23-102-008-0000 20-23-102-008-0000 20-23-106-043-0000 20-23-108-014-0000 20-23-104-003-0000 20-23-104-003-0000 20-14-318-015-0000 20-14-318-015-0000 20-14-412-020-0000 20-16-414-037-00000 20-16-415-004-0000 20-15-116-001-0000 | 825 W SOTH PL 700 E 63RD ST 1403 E 65TH PL 6447 S KIMBARK AVE 6441 S COTTAGE GROVE AVE 6328 S GREENWOOD AVE 6328 S GREENWOOD AVE 6315 S DREXEL AVE 835 E 63RD ST 6300 S GREENWOOD AVE 1154 E 63RD ST 6239 S GREENWOOD AVE 6236 S KIMBARK AVE 6066 S STATE ST 6107 S STEWART AVE 5701 S INDIANA AVE | Owned by City | - - - - - | RS-3 B3-3 RM-5 RS-2 B3-2 RT-4 PD 723 B1-3 B3-3 PD 723 PD 723 RM-5 RM-5 C1-2 RS-3 RM-5 | 20 NEW CITY 20 WOODLAWN 20 WASHINGTON PARK 20 ENGLEWOOD 20 WASHINGTON PARK | Verified Verified Unverified | 2/25/2000 - |
| 20-08-221-013-0000 20-15-422-027-0000 20-23-210-003-0000 20-23-212-016-0000 20-23-102-008-0000 20-23-106-043-0000 20-23-106-043-0000 20-23-104-003-0000 20-23-104-003-0000 20-14-318-015-0000 20-14-317-009-0000 20-14-412-020-0000 20-16-415-004-0000 20-16-415-004-0000 20-16-100-059-0000 | 825 W SOTH PL 700 E 63RD ST 1403 E 65TH PL 6447 S KIMBARK AVE 6441 S COTTAGE GROVE AVE 6328 S GREENWOOD AVE 6328 S WOODLAWN AVE 6315 S DREXEL AVE 835 E 63RD ST 6300 S GREENWOOD AVE 1154 E 63RD ST 6239 S GREENWOOD AVE 6236 S KIMBARK AVE 6066 S STATE ST 6107 S STEWART AVE 5701 S INDIANA AVE 5624 S EMERALD AVE | Owned by City | | RS-3 B3-3 RM-5 RS-2 B3-2 RT-4 PD 723 B3-3 PD 723 RM-5 C1-2 RS-3 RM-5 RM-5 RM-5 RM-5 RM-5 RM-5 | 20 NEW CITY 20 WOODLAWN 20 WASHINGTON PARK 20 ENGLEWOOD | Verified Verified Verified Unverified | 2/25/2000 - |
| 20-08-221-013-0000 20-15-422-027-0000 20-23-212-016-0000 20-23-212-016-0000 20-23-102-008-0000 20-23-108-010-0000 20-23-104-003-0000 20-23-104-003-0000 20-23-106-038-0000 20-14-318-015-0000 20-14-317-009-0000 20-14-412-020-0000 20-16-414-037-0000 20-16-415-001-0000 20-16-116-001-0000 20-16-116-001-0000 20-16-110-059-0000 20-16-120-009-0000 | 825 W 50TH PL 700 E 63RD ST 1403 E 65TH PL 6447 S KIMBARK AVE 6441 S COTTAGE GROVE AVE 6328 S GREENWOOD AVE 6328 S GREENWOOD AVE 6315 S DREXEL AVE 833 E 63RD ST 6300 S GREENWOOD AVE 1154 E 63RD ST 6239 S GREENWOOD AVE 6236 S KIMBARK AVE 6066 S STATE ST 6107 S STEWART AVE 5701 S INDIANA AVE 5624 S EMBRALD AVE 5845 S HALSTED ST | Owned by City | - - - - - | RS-3 B3-3 RM-5 RS-2 B3-2 RT-4 PD 723 B1-3 B3-3 PD 723 PD 723 RM-5 RM-5 C1-2 RS-3 RM-5 RM-5 RM-5 RM-5 | 20 NEW CITY 20 WOODLAWN 20 ENGLEWOOD | Verified Verified Verified Unverified | 2/25/2000 - |
| 20-08-221-013-0000 20-15-422-027-0000 20-13-422-003-0000 20-23-212-016-0000 20-23-102-008-0000 20-23-102-008-0000 20-23-108-014-0000 20-23-104-003-0000 20-23-104-003-0000 20-14-318-015-0000 20-14-318-015-0000 20-14-412-020-0000 20-16-414-037-00000 20-16-415-004-0000 20-16-100-059-00000 20-16-100-059-00000 20-16-100-059-00000 20-16-110-009-00000 20-15-312-025-00000 | 825 W SOTH PL 700 E 63RD ST 1403 E 65TH PL 6447 S KIMBARK AVE 6441 S COTTAGE GROVE AVE 6328 S GREENWOOD AVE 6328 S GREENWOOD AVE 6315 S DREXEL AVE 835 E 63RD ST 6300 S GREENWOOD AVE 1154 E 63RD ST 6239 S GREENWOOD AVE 6236 S KIMBARK AVE 6066 S STATE ST 6107 S STEWART AVE 5701 S INDIANA AVE 5624 S EMERALD AVE 5845 S HALSTED ST 6255 S STATE ST | Owned by City | | RS-3 B3-3 RM-5 RS-2 B3-2 RT-4 PD 723 B3-3 PD 723 RM-5 C1-2 RS-3 RM-5 RM-5 RM-5 RM-5 RM-5 RM-5 | 20 NEW CITY 20 WOODLAWN 20 WASHINGTON PARK 20 ENGLEWOOD | Verified Verified Verified Unverified | 2/25/2000 - |
| 20-08-221-013-0000 20-15-422-027-0000 20-23-212-016-0000 20-23-212-016-0000 20-23-102-008-0000 20-23-108-010-0000 20-23-104-003-0000 20-23-104-003-0000 20-23-106-038-0000 20-14-318-015-0000 20-14-317-009-0000 20-14-412-020-0000 20-16-414-037-0000 20-16-415-001-0000 20-16-116-001-0000 20-16-116-001-0000 20-16-110-059-0000 20-16-120-009-0000 | 825 W 50TH PL 700 E 63RD ST 1403 E 65TH PL 6447 S KIMBARK AVE 6441 S COTTAGE GROVE AVE 6328 S GREENWOOD AVE 6328 S GREENWOOD AVE 6315 S DREXEL AVE 833 E 63RD ST 6300 S GREENWOOD AVE 1154 E 63RD ST 6239 S GREENWOOD AVE 6236 S KIMBARK AVE 6066 S STATE ST 6107 S STEWART AVE 5701 S INDIANA AVE 5624 S EMBRALD AVE 5845 S HALSTED ST | Owned by City | | RS-3 B3-3 RM-5 RM-5 RS-2 B3-2 RT-4 PD 723 B1-3 B3-3 PD 723 RM-5 RM-5 C1-2 RM-5 RM-5 RM-5 RM-5 RS-3 RM-5 RS-3 RM-5 RS-3 RM-5 RS-3 RM-5 RS-3 RM-5 RS-3 RM-5 RS-3 RM-5 RS-3 RM-5 RS-3 RM-5 RS-3 RM-5 RS-3 RM-5 RS-3 RM-5 RS-3 RM-5 RM-5 RM-5 RM-5 RM-5 RM-5 RM-5 RM-5 | 20 NEW CITY 20 WOODLAWN 20 WASHINGTON PARK 20 ENGLEWOOD 20 WASHINGTON PARK 20 ENGLEWOOD 20 ENGLEWOOD 20 ENGLEWOOD | Verified Verified Verified Unverified | 2/25/2000 - |
| 20-08-221-013-0000 20-15-422-027-0000 20-23-20-003-0000 20-23-212-016-0000 20-23-102-008-0000 20-23-106-043-0000 20-23-106-043-0000 20-23-108-014-0000 20-23-104-003-0000 20-14-318-015-0000 20-14-317-009-0000 20-16-414-037-0000 20-16-415-004-0000 20-16-116-001-0000 20-16-110-0059-0000 20-16-120-009-0000 20-16-120-009-0000 20-16-120-009-0000 20-16-120-009-0000 20-16-120-009-0000 20-16-120-000000 20-16-120-000000000000000000000000000000 | 825 W 50TH PL 700 E 63RD ST 1403 E 65TH PL 6447 S KIMBARK AVE 6441 S COTTAGE GROVE AVE 6328 S GREENWOOD AVE 6328 S GREENWOOD AVE 6328 S WOODLAWN AVE 6315 S DREXEL AVE 835 E 63RD ST 6300 S GREENWOOD AVE 1154 E 63RD ST 6239 S GREENWOOD AVE 154 E 63RD ST 6239 S GREENWOOD AVE 6236 S KIMBARK AVE 6066 S STATE ST 6107 S STEWART AVE 5701 S INDIANA AVE 5624 S EMERALD AVE 5845 S HALSTED ST 6255 S STATE ST 325 W 615T ST | Owned by City | | RS-3 B3-3 RM-5 RS-2 B3-2 RT-4 PD 723 B1-3 B3-3 PD 723 PD 723 RM-5 C1-2 RS-3 M1-2 C1-2 RS-3 M1-2 C1-2 RS-3 | 20 NEW CITY 20 WOODLAWN 20 WASHINGTON PARK 20 ENGLEWOOD 20 ENGLEWOOD 20 ENGLEWOOD 20 WASHINGTON PARK 20 ENGLEWOOD 20 WASHINGTON PARK 20 ENGLEWOOD 20 WASHINGTON PARK 20 ENGLEWOOD | Verified Verified Verified Unverified | 2/25/2000 - |
| 20-08-221-013-0000 20-15-422-027-0000 20-23-212-016-0000 20-23-212-016-0000 20-23-102-008-0000 20-23-108-010-0000 20-23-108-010-0000 20-23-108-010-0000 20-23-108-010-0000 20-23-101-039-0000 20-13-10-039-0000 20-14-317-009-0000 20-14-412-020-0000 20-16-418-004-0000 20-15-116-001-0000 20-16-120-009-0000 20-16-120-009-0000 20-16-120-009-0000 20-16-115-021-0000 20-16-115-021-0000 20-16-115-021-0000 20-16-115-021-0000 20-16-115-021-0000 20-16-115-021-0000 20-16-112-033-0000 20-15-112-033-0000 20-15-112-033-0000 | 825 W 50TH PL 700 E 63RD ST 1403 E 65TH PL 6447 S KIMBARK AVE 6441 S COTTAGE GROVE AVE 6328 S GREENWOOD AVE 6328 S GREENWOOD AVE 6328 S GREENWOOD AVE 1532 S DREXEL AVE 835 E 63RD ST 6300 S GREENWOOD AVE 154 E 63RD ST 6239 S GREENWOOD AVE 16236 S KIMBARK AVE 6066 S STATE ST 6107 S STEWART AVE 5701 S INDIANA AVE 5845 S HALSTED ST 6255 S STATE ST 525 W 61ST ST 6145 S PRINCETON AVE 5801 S INDIANA AVE | Owned by City | | RS-3 B3-3 RM-5 RS-2 B3-2 RT-4 PD 723 B1-3 B3-3 PD 723 PD 723 RM-5 RM-5 RM-5 RM-5 C1-2 RS-3 RM-5 RM-5 RM-5 RM-5 RM-5 RM-5 RM-5 RM-5 | 20 NEW CITY 20 WOODLAWN 20 WASHINGTON PARK 20 ENGLEWOOD 20 WASHINGTON PARK 20 ENGLEWOOD 20 WASHINGTON PARK 20 WOODLAWN | Verified Verified Verified Unverified | 2/25/2000 - |
| 20-08-221-013-0000 20-15-422-027-0000 20-23-220-003-0000 20-23-212-016-0000 20-23-102-008-0000 20-23-106-043-0000 20-23-104-003-0000 20-23-104-003-0000 20-23-104-003-0000 20-13-104-003-0000 20-14-318-015-0000 20-14-317-009-0000 20-16-415-004-0000 20-15-116-001-0000 20-15-116-001-0000 20-15-312-025-0000 20-16-415-021-0000 20-16-415-021-0000 20-16-115-011-0000 20-15-312-025-0000 20-16-415-021-0000 20-16-415-021-0000 20-16-415-031-0000 20-16-415-031-0000 20-15-122-033-0000 20-15-122-033-0000 20-15-403-0317-0000 | 825 W 50TH PL 700 E 63RD ST 1403 E 65TH PL 6447 S KIMBARK AVE 6441 S COTTAGE GROVE AVE 6328 S GREENWOOD AVE 6328 S GREENWOOD AVE 6328 S GREENWOOD AVE 6315 S DREXEL AVE 833 E 63RD ST 6300 S GREENWOOD AVE 1154 E 63RD ST 6300 S GREENWOOD AVE 6236 S KIMBARK AVE 6066 S STATE ST 6107 S STEWART AVE 5701 S INDIANA AVE 5804 S EMERALD AVE 5845 S HALSTED ST 6255 S STATE ST 325 W 61ST ST 6145 S PRINCETON AVE 5801 S INDIANA AVE 6041 S EBERHART AVE 6041 S EBERHART AVE | Owned by City | | RS-3 B3-3 RM-5 RS-2 B3-2 RT-4 PD 723 B1-3 B3-3 PD 723 PD 723 RM-5 C1-2 RS-3 RM-5 C1-2 C1-2 RS-3 RS-3 RS-3 RS-3 RS-3 RS-3 RS-3 RS-3 | 20 NEW CITY 20 WOODLAWN 20 WASHINGTON PARK 20 ENGLEWOOD 20 WASHINGTON PARK 20 OODLAWN 20 WOODLAWN | Verified Verified Verified Unverified | 2/25/2000 - |
| 20-08-221-013-0000 20-15-402-0000 20-13-422-007-0000 20-23-212-016-0000 20-23-102-008-0000 20-23-106-043-0000 20-23-108-014-0000 20-23-108-013-0000 20-23-104-003-0000 20-23-104-003-0000 20-14-318-015-0000 20-14-318-015-0000 20-14-412-020-0000 20-16-414-037-0000 20-16-415-004-0000 20-16-100-059-0000 20-16-415-004-0000 20-16-415-021-0000 20-16-415-021-0000 20-16-415-021-0000 20-16-415-021-0000 20-16-415-021-0000 20-16-415-021-0000 20-16-415-021-00000 20-15-403-017-00000 20-15-403-017-00000 20-15-403-017-00000 20-15-403-017-00000 20-15-403-017-00000 20-15-403-017-00000 20-15-403-017-00000 20-15-406-007-00000 | 825 W SOTH PL 700 E 63RD ST 1403 E 65TH PL 6447 S KIMBARK AVE 6441 S COTTAGE GROVE AVE 6328 S GREENWOOD AVE 6328 S GREENWOOD AVE 6328 S GREENWOOD AVE 6315 S DREXEL AVE 835 E 63RD ST 6300 S GREENWOOD AVE 1154 E 63RD ST 6239 S GREENWOOD AVE 6236 S KIMBARK AVE 6066 S STATE ST 6107 S STEWART AVE 5701 S INDIANA AVE 5701 S INDIANA AVE 5624 S EMERALD AVE 5845 S HALSTED ST 6255 S STATE ST 325 W 61ST ST 6145 S PRINCETON AVE 5801 S INDIANA AVE 6041 S EBERHART AVE 6048 S ST LAWRENCE AVE 6048 S ST LAWRENCE AVE | Owned by City | | RS-3 B3-3 RM-5 RS-2 B3-2 RT-4 PD 723 B1-3 B3-3 PD 723 PD 723 RM-5 C1-2 RS-3 RM-5 RS-3 RM-5 RS-3 RM-5 RS-3 RM-5 RS-3 RM-5 RS-3 RM-5 RS-3 RM-5 RS-3 RM-5 RS-3 RM-5 RS-3 RM-5 RS-3 RM-5 RS-3 RM-5 RS-3 RM-5 RS-3 RM-5 RS-3 RM-5 | 20 NEW CITY 20 WOODLAWN 20 WASHINGTON PARK 20 ENGLEWOOD 20 WASHINGTON PARK 20 ENGLEWOOD 20 ENGLEWOOD 20 ENGLEWOOD 20 WASHINGTON PARK 20 WOODLAWN 20 WOODLAWN 20 WOODLAWN | Verified Verified Verified Unverified | 2/25/2000 - |
| 20-08-221-013-0000 20-15-422-027-0000 20-23-212-016-0000 20-23-212-016-0000 20-23-102-008-0000 20-23-108-010-0000 20-23-108-010-0000 20-23-108-010-0000 20-23-104-003-0000 20-23-106-038-0000 20-13-10-039-0000 20-14-317-009-0000 20-14-412-020-0000 20-16-415-004-0000 20-15-116-001-0000 20-15-312-025-0000 20-16-418-004-0000 20-15-312-025-0000 20-16-418-004-0000 20-15-312-025-0000 20-16-418-004-0000 20-15-12-033-0000 20-15-404-032-0000 20-15-404-032-0000 20-15-406-007-00000 20-15-406-007-00000 20-15-406-007-00000 | 825 W 50TH PL 700 E 63RD ST 1403 E 65TH PL 6447 S KIMBARK AVE 6441 S COTTAGE GROVE AVE 6328 S GREENWOOD AVE 6328 S GREENWOOD AVE 6328 S GREENWOOD AVE 6315 S DREXEL AVE 835 E 63RD ST 6300 S GREENWOOD AVE 1154 E 63RD ST 6239 S GREENWOOD AVE 1639 S GREENWOOD AVE 1639 S GREENWOOD AVE 6236 S KIMBARK AVE 6066 S STATE ST 6107 S STEWART AVE 5701 S INDIANA AVE 5845 S HALSTED ST 6255 S STATE ST 325 W 61ST ST 6145 S PRINCETON AVE 5801 S INDIANA AVE 6041 S EBERHART AVE 6048 S ST LAWRENCE AVE 6048 S ST LAWRENCE AVE 6048 S ST CHAMPLAIN AVE 6048 S ST CHAMPLAIN AVE 6048 S ST CHAMPLAIN AVE 6045 S CHAMPLAIN AVE | Owned by City | | RS-3 B3-3 RM-5 RS-2 B3-2 RT-4 PD 723 B1-3 B3-3 PD 723 PD 723 RM-5 C1-2 RS-3 RM-5 C1-2 RS-3 RM-5 RM-5 RM-5 B3-3 RM-5 RM-5 RM-5 RM-5 RM-5 RM-5 RM-5 RM-5 | 20 NEW CITY 20 WOODLAWN 20 WASHINGTON PARK 20 ENGLEWOOD 20 ENGLEWOOD 20 ENGLEWOOD 20 ENGLEWOOD 20 ENGLEWOOD 20 ENGLEWOOD 20 WASHINGTON PARK 20 ENGLEWOOD 20 WASHINGTON PARK 20 ENGLEWOOD 20 WASHINGTON PARK 20 WOODLAWN 20 WOODLAWN 20 WOODLAWN 20 WOODLAWN 20 WOODLAWN | Verified Verified Verified Unverified | 2/25/2000 - |
| 20-08-221-013-0000 20-15-422-027-0000 20-13-422-007-0000 20-23-212-016-0000 20-23-102-008-0000 20-23-106-043-0000 20-23-108-010-0000 20-23-108-010-0000 20-23-108-038-0000 20-13-108-038-0000 20-14-318-015-0000 20-14-318-015-0000 20-16-415-001-0000 20-16-115-001-0000 20-16-115-001-0000 20-15-312-005-0000 20-16-418-001-0000 20-15-312-025-0000 20-16-418-001-0000 20-15-122-033-0000 20-15-408-001-0000 20-15-408-001-0000 20-15-408-001-0000 20-15-408-001-0000 20-15-408-001-0000 20-15-408-001-0000 20-15-408-001-0000 20-15-408-001-0000 20-15-408-001-0000 20-15-408-001-0000 20-15-408-001-0000 20-15-408-001-0000 20-15-410-188-0000 20-15-410-188-0000 20-15-410-188-0000 | 825 W 50TH PL 700 E 63RD ST 1403 E 65TH PL 6447 S KIMBARK AVE 6441 S COTTAGE GROVE AVE 6328 S GREENWOOD AVE 6328 S GREENWOOD AVE 6328 S GREENWOOD AVE 6315 S DREXEL AVE 833 E 63RD ST 6300 S GREENWOOD AVE 1154 E 63RD ST 6300 S GREENWOOD AVE 6236 S KIMBARK AVE 6066 S STATE ST 6107 S STEWART AVE 5701 S INDIANA AVE 5624 S EMERALD AVE 5845 S HALSTED ST 6255 S STATE ST 325 W 61ST ST 6155 S FRINCETON AVE 5801 S INDIANA AVE 6041 S EBERHART AVE 6041 S EBERHART AVE 6041 S TAWRENCE AVE 6041 S TAWRENCE AVE 6041 S CHAMPLAIN AVE | Owned by City | | RS-3 B3-3 RM-5 RS-2 B3-2 RT-4 PD 723 B1-3 B3-3 PD 723 PD 723 RM-5 C1-2 RS-3 RM-5 RS-3 RM-5 RS-3 RS-3 RS-3 RS-3 RM-5 RS-3 RM-5 RS-3 RS-3 RM-5 RS-3 RS-3 RM-5 RS-3 RS-3 RM-5 RS-3 RS-3 RM-5 RS-3 RS-3 RS-3 RS-3 RS-3 RS-3 RS-3 RS-3 | 20 NEW CITY 20 WOODLAWN 20 WASHINGTON PARK 20 ENGLEWOOD 20 WASHINGTON PARK 20 WOODLAWN | Verified Verified Verified Unverified | 2/25/2000 - |
| 20-08-221-013-0000 20-15-402-0000 20-13-422-007-0000 20-23-212-016-0000 20-23-102-008-0000 20-23-102-008-0000 20-23-106-043-0000 20-23-108-014-0000 20-23-104-003-0000 20-23-104-003-0000 20-14-318-015-0000 20-14-318-015-0000 20-14-412-020-0000 20-16-414-037-0000 20-16-415-004-0000 20-15-116-001-0000 20-16-415-004-0000 20-15-312-025-0000 20-16-415-021-00000 20-15-312-025-0000 20-16-415-021-00000 20-15-403-017-00000 20-15-403-017-00000 20-15-403-017-00000 20-15-406-007-00000 20-15-406-007-00000 20-15-406-007-00000 20-15-406-007-00000 20-15-406-007-00000 20-15-406-0000000000000000000000000000000000 | 825 W SOTH PL 700 E 63RD ST 1403 E 65TH PL 6447 S KIMBARK AVE 6441 S COTTAGE GROVE AVE 6328 S GREENWOOD AVE 6328 S GREENWOOD AVE 6328 S GREENWOOD AVE 6315 S DREXEL AVE 835 E 63RD ST 6300 S GREENWOOD AVE 1154 E 63RD ST 6239 S GREENWOOD AVE 6236 S KIMBARK AVE 6066 S STATE ST 6107 S STEWART AVE 5701 S INDIANA AVE 5624 S EMERALD AVE 5845 S HAJSTE D ST 6255 S STATE ST 325 W 61ST ST 6255 S STATE ST 6256 S FRINCETON AVE 5801 S INDIANA AVE 6041 S EBERHART AVE 6045 S CHAMPLAIN AVE 6059 S RHODES AVE 5930 S LEATAVETTE AVE 349 W 60TH PL | Owned by City | | RS-3 B3-3 RM-5 RS-2 B3-2 RT-4 PD 723 B1-3 B3-3 PD 723 PD 723 RM-5 C1-2 RS-3 RM-5 RS-3 RM-5 RS-3 RM-5 RS-3 RM-5 RS-3 RM-5 RS-3 RM-5 RS-3 RM-5 RS-3 RM-5 RS-3 RM-5 RS-3 RM-5 RS-3 RM-5 RS-3 RM-5 RS-3 RM-5 RS-3 RM-5 RS-3 RM-5 RS-3 RM-5 RS-3 RM-5 RS-3 RM-5 RS-3 RM-5 RS-3 RM-5 RS-3 RM-5 RS-3 RM-5 RS-3 RM-5 RS-3 RM-5 RS-3 RM-5 RS-3 RM-5 RS-3 RM-5 RS-3 RM-5 RS-3 RM-5 RS-3 RM-5 RS-3 RM-5 RS-3 RM-5 RS-3 RM-5 RS-3 RM-5 RS-3 RM-5 RS-3 RM-5 RS-3 RM-5 RS-3 RM-5 RS-3 RM-5 RS-3 RM-5 RS-3 RM-5 RS-3 RM-5 RS-3 RM-5 RS-3 RM-5 RS-3 RM-5 RS-3 RM-5 RS-3 RM-5 RS-3 RM-5 RS-3 RM-5 RS-3 RM-5 RS-3 RS-3 RM-5 RS-3 RS-3 RM-5 RS-3 RS-3 RM-5 RS-3 RS-3 RS-3 RS-3 RS-3 RS-3 RS-3 RS-3 | 20 NEW CITY 20 WOODLAWN 20 WASHINGTON PARK 20 ENGLEWOOD 20 WASHINGTON PARK 20 WOODLAWN 20 WASHINGTON PARK 20 ENGLEWOOD | Verified Verified Verified Unverified | 2/25/2000 - |
| 20-08-221-013-0000 20-15-422-027-0000 20-23-212-016-0000 20-23-212-016-0000 20-23-102-008-0000 20-23-108-010-0000 20-23-108-010-0000 20-23-108-010-0000 20-23-104-039-0000 20-23-101-039-0000 20-13-101-039-0000 20-14-117-009-0000 20-14-117-009-0000 20-16-415-004-0000 20-15-116-001-0000 20-15-116-001-0000 20-15-312-025-0000 20-16-312-025-0000 20-16-418-004-0000 20-15-312-033-0000 20-15-404-032-0000 20-15-404-032-0000 20-15-406-007-0000 20-15-406-007-0000 20-15-406-007-0000 20-15-406-007-0000 20-15-406-007-0000 20-16-405-046-0000 20-16-405-046-0000 20-16-409-004-0000 20-16-409-004-0000 20-16-409-004-0000 | 825 W 50TH PL 700 E 63RD ST 1403 E 65TH PL 6447 S KIMBARK AVE 6441 S COTTAGE GROVE AVE 6328 S GREENWOOD AVE 6328 S GREENWOOD AVE 6328 S GREENWOOD AVE 6315 S DREXEL AVE 835 E 63RD ST 6300 S GREENWOOD AVE 1154 E 63RD ST 6239 S GREENWOOD AVE 1154 E 63RD ST 6239 S GREENWOOD AVE 6236 S KIMBARK AVE 6066 S STATE ST 6107 S STEWART AVE 5701 S INDIANA AVE 5624 S EMBRALD AVE 5845 S HALSTED ST 6255 S STATE ST 325 W 61ST ST 6145 S PRINCETON AVE 5801 S INDIANA AVE 6048 S ST LAWRENCE AVE 6048 S ST LAWRENCE AVE 6048 S ST CHAWRENCE AVE 6045 S CHAMPLAIN AVE 6159 S RHODES AVE 5930 S LAFAVETTE AVE 349 W 60TH PL 326 W 58TH ST | Owned by City | | RS-3 B3-3 RM-5 RS-2 B3-2 RT-4 PD 723 B1-3 B1-3 PD 723 PD 723 PD 723 RM-5 C1-2 RS-3 RM-5 C1-2 RS-3 RM-5 RM-5 RM-5 RM-5 RM-5 RM-5 RM-5 RM-5 | 20 NEW CITY 20 WOODLAWN 20 WASHINGTON PARK 20 ENGLEWOOD 20 WASHINGTON PARK 20 WOODLAWN 20 RIGLEWOOD 20 ENGLEWOOD 20 ENGLEWOOD | Verified Verified Verified Unverified | 2/25/2000 - |
| 20-08-221-013-0000 20-15-422-027-0000 20-13-422-007-0000 20-23-212-016-0000 20-23-102-008-0000 20-23-108-0010 20-23-108-014-0000 20-23-108-010-0000 20-23-108-010-0000 20-23-108-0000 20-13-108-0000 20-14-118-015-0000 20-14-117-009-0000 20-16-415-004-0000 20-15-116-001-0000 20-15-116-001-0000 20-15-112-009-0000 20-15-112-009-0000 20-15-112-009-0000 20-15-122-033-0000 20-15-122-033-0000 20-15-406-007-0000 20-15-406-007-0000 20-15-406-007-0000 20-16-409-004-0000 20-16-409-004-0000 20-16-409-004-0000 20-16-409-004-0000 20-16-409-004-0000 20-16-409-004-0000 20-16-409-004-0000 20-16-409-004-0000 20-16-410-004-0000 20-16-410-004-0000 20-16-410-004-0000 20-16-409-004-0000 20-16-410-004-00000 20-16-410-004-00000 20-16-410-004-00000 20-16-410-004-00000 20-16-410-004-00000 20-16-414-026-0000 | 825 W 50TH PL 700 E 63RD ST 1403 E 65TH PL 6447 S KIMBARK AVE 6441 S COTTAGE GROVE AVE 6328 S GREENWOOD AVE 6328 S GREENWOOD AVE 6328 S GREENWOOD AVE 6315 S DREXEL AVE 833 E 63RD ST 6300 S GREENWOOD AVE 1154 E 63RD ST 6300 S GREENWOOD AVE 6239 S STATE ST 6107 S STEWART AVE 5701 S INDIANA AVE 5645 S HALSTED ST 6255 S STATE ST 325 W 61ST ST 6155 S FRINCETON AVE 5801 S INDIANA AVE 6041 S EBERHART AVE 6041 S EBERHART AVE 6041 S EBERHART AVE 6041 S CHAMPLAIN AVE | Owned by City | | RS-3 B3-3 RM-5 RS-2 B3-2 RT-4 PD 723 B1-3 B3-3 PD 723 PD 723 RM-5 C1-2 RS-3 RM-5 RS-3 RM-5 RS-3 RS-3 RM-5 RS-3 RS-3 RM-5 RS-3 RS-3 RM-5 RS-3 RS-3 RM-5 RS-3 RS-3 RS-3 RS-3 RM-5 RS-3 RS-3 RS-3 RS-3 RS-3 RS-3 RS-3 RS-3 | 20 NEW CITY 20 WOODLAWN 20 WASHINGTON PARK 20 ENGLEWOOD 20 WASHINGTON PARK 20 WOODLAWN 20 WASHINGTON PARK 20 ENGLEWOOD | Verified Verified Verified Unverified | 2/25/2000 - |
| 20-08-221-013-0000 20-15-402-007-0000 20-13-402-007-0000 20-23-102-008-0000 20-23-102-008-0000 20-23-106-043-0000 20-23-108-014-0000 20-23-108-014-0000 20-23-104-003-0000 20-23-104-003-0000 20-13-104-038-0000 20-14-318-015-0000 20-14-318-015-0000 20-16-414-037-0000 20-16-414-037-0000 20-16-415-004-0000 20-15-116-001-0000 20-16-100-059-0000 20-16-415-021-0000 20-16-415-021-0000 20-16-415-021-0000 20-15-312-025-0000 20-16-415-021-0000 20-15-403-017-0000 20-15-403-017-0000 20-15-406-007-0000 20-15-406-007-0000 20-15-406-007-0000 20-16-409-004-0000 20-16-209-015-0000 20-16-419-004-0000 20-16-209-015-00000 20-16-141-026-00000 20-15-141-026-00000 20-15-141-026-00000 20-15-141-026-00000 20-15-141-026-00000 20-15-141-026-00000 | 825 W SOTH PL 700 E 63RD ST 1403 E 65TH PL 6447 S KIMBARK AVE 6441 S COTTAGE GROVE AVE 6328 S GREENWOOD AVE 6328 S GREENWOOD AVE 6328 S GREENWOOD AVE 6315 S DREXEL AVE 835 E 63RD ST 6300 S GREENWOOD AVE 1154 E 63RD ST 6239 S GREENWOOD AVE 6236 S KIMBARK AVE 6066 S STATE ST 6107 S STEWART AVE 5701 S INDIANA AVE 5624 S EMERALD AVE 5845 S HAJSTED ST 6255 S STATE ST 6255 S STATE ST 6256 S FRINCETON AVE 5801 S INDIANA AVE 6041 S EBERHART AVE 6041 S EBERHART AVE 6045 S CHAMPLAIN AVE 6045 S CHAMPLAIN AVE 6045 S CHAMPLAIN AVE 6199 S RHODES AVE 5930 S LEATAWETTE AVE 6199 S RHODES AVE 5930 S LEATAWETTE AVE 1326 W 58TH ST 6130 S EVANS AVE 5525 S HALSTED ST | Owned by City | | RS-3 B3-3 RM-5 RS-2 B3-2 RT-4 PD 723 B1-3 B3-3 PD 723 PD 723 RM-5 C1-2 RS-3 RM-5 RS-3 RM-5 RS-3 RM-5 RS-3 RM-5 RS-3 RM-5 RS-3 RM-5 RS-3 RM-5 RS-3 RM-5 RS-3 RM-5 RS-3 RM-5 RS-3 RM-5 RS-3 RM-5 RS-3 RM-5 RS-3 RM-5 RS-3 RM-5 RS-3 RM-5 RS-3 RM-5 RS-3 RM-5 RS-3 RM-5 RS-3 RM-5 RS-3 RM-5 RS-3 RM-5 RS-3 RM-5 RS-3 RM-5 RS-3 RM-5 RS-3 RM-5 RS-3 RM-5 RS-3 RM-5 RS-3 RM-5 RS-3 RM-5 RS-3 RM-5 RS-3 RM-5 RS-3 RM-5 RS-3 RM-5 RS-3 RM-5 RS-3 RM-5 RS-3 RM-5 RS-3 RM-5 RS-3 RM-5 RS-3 RM-5 RS-3 RM-5 RS-3 RM-5 RS-3 RM-5 RS-3 RM-5 RS-3 RM-5 RS-3 RM-5 RS-3 RM-5 RS-3 RM-5 RS-3 RM-5 RS-3 RM-5 RS-3 RM-5 RS-3 RM-5 RS-3 RM-5 RS-3 RS-3 RM-5 RS-3 RS-3 RM-5 RS-3 RS-3 RM-5 RS-3 RS-3 RS-3 RS-3 RS-3 RS-3 RS-3 RS-3 | 20 NEW CITY 20 WOODLAWN 20 WASHINGTON PARK 20 ENGLEWOOD 20 WASHINGTON PARK 20 ENGLEWOOD 20 ENGLEWOOD 20 WASHINGTON PARK 20 WOODLAWN 20 ENGLEWOOD 20 ENGLEWOOD 20 ENGLEWOOD 20 ENGLEWOOD 20 ENGLEWOOD | Verified Verified Verified Unverified | 2/25/2000 - |
| 20-08-221-013-0000 20-15-422-027-0000 20-13-422-007-0000 20-23-212-016-0000 20-23-102-008-0000 20-23-108-0010 20-23-108-014-0000 20-23-108-010-0000 20-23-108-010-0000 20-23-108-0000 20-13-108-0000 20-14-118-015-0000 20-14-117-009-0000 20-16-415-004-0000 20-15-116-001-0000 20-15-116-001-0000 20-15-112-009-0000 20-15-112-009-0000 20-15-112-009-0000 20-15-122-033-0000 20-15-122-033-0000 20-15-406-007-0000 20-15-406-007-0000 20-15-406-007-0000 20-16-409-004-0000 20-16-409-004-0000 20-16-409-004-0000 20-16-409-004-0000 20-16-409-004-0000 20-16-409-004-0000 20-16-409-004-0000 20-16-409-004-0000 20-16-410-004-0000 20-16-410-004-0000 20-16-410-004-0000 20-16-409-004-0000 20-16-410-004-00000 20-16-410-004-00000 20-16-410-004-00000 20-16-410-004-00000 20-16-410-004-00000 20-16-414-026-0000 | 825 W 50TH PL 700 E 63RD ST 1403 E 65TH PL 6447 S KIMBARK AVE 6441 S COTTAGE GROVE AVE 6328 S GREENWOOD AVE 6328 S GREENWOOD AVE 6328 S GREENWOOD AVE 6315 S DREXEL AVE 833 E 63RD ST 6300 S GREENWOOD AVE 1154 E 63RD ST 6300 S GREENWOOD AVE 6239 S STATE ST 6107 S STEWART AVE 5701 S INDIANA AVE 5645 S HALSTED ST 6255 S STATE ST 325 W 61ST ST 6155 S FRINCETON AVE 5801 S INDIANA AVE 6041 S EBERHART AVE 6041 S EBERHART AVE 6041 S EBERHART AVE 6041 S CHAMPLAIN AVE | Owned by City | | RS-3 B3-3 RM-5 RS-2 B3-2 RT-4 PD 723 B1-3 B3-3 PD 723 PD 723 RM-5 C1-2 RS-3 RM-5 RS-3 RM-5 RS-3 RS-3 RM-5 RS-3 RS-3 RM-5 RS-3 RS-3 RM-5 RS-3 RS-3 RM-5 RS-3 RS-3 RS-3 RS-3 RM-5 RS-3 RS-3 RS-3 RS-3 RS-3 RS-3 RS-3 RS-3 | 20 NEW CITY 20 WOODLAWN 20 WASHINGTON PARK 20 ENGLEWOOD 20 ENGLEWOOD 20 ENGLEWOOD 20 ENGLEWOOD 20 ENGLEWOOD 20 ENGLEWOOD 20 WASHINGTON PARK 20 OODLAWN 20 WOODLAWN 20 ENGLEWOOD 20 ENGLEWOOD 20 ENGLEWOOD 20 ENGLEWOOD 20 WOODLAWN 20 WOODLAWN 20 WOODLAWN 20 WOODLAWN 20 ENGLEWOOD 20 ENGLEWOOD 20 ENGLEWOOD 20 ENGLEWOOD | Verified Verified Verified Unverified | 2/25/2000 - |
| 20-08-221-013-0000 20-15-422-027-0000 20-13-220-003-0000 20-23-1012-008-0000 20-23-102-008-0000 20-23-108-010-0000 20-23-108-010-0000 20-23-104-003-0000 20-23-104-003-0000 20-23-101-039-0000 20-14-318-015-0000 20-14-318-015-0000 20-14-317-009-0000 20-16-415-004-0000 20-15-116-001-0000 20-15-312-005-0000 20-15-312-025-0000 20-16-312-03-0000 20-15-312-03-0000 20-15-312-03-0000 20-15-404-032-0000 20-15-404-032-0000 20-15-406-007-0000 20-15-406-007-0000 20-15-406-007-0000 20-15-406-007-0000 20-15-406-007-0000 20-15-406-007-0000 20-15-414-018-0000 20-16-409-004-0000 20-16-409-004-0000 20-16-419-0000 20-16-419-0000 20-16-419-0000 20-16-419-0000 20-16-419-0000 20-16-419-0000 20-16-419-0000 20-16-410-0000 20-16-410-00000 20-16-410-00000 20-16-410-00000 | 825 W 50TH PL 700 E 63RD ST 1403 E 65TH PL 6447 S KIMBARK AVE 6441 S COTTAGE GROVE AVE 6328 S GREENWOOD AVE 6328 S GREENWOOD AVE 6328 S GREENWOOD AVE 6328 S GREENWOOD AVE 154 E 63RD ST 6300 S GREENWOOD AVE 1154 E 63RD ST 6239 S GREENWOOD AVE 6236 S KIMBARK AVE 6066 S STATE ST 6107 S STEWART AVE 5701 S INDIANA AVE 5845 S HALSTED ST 6255 S STATE ST 325 W 61ST ST 6145 S PRINCETON AVE 5801 S INDIANA AVE 6048 S ST LAWRENCE AVE 6049 S ST LAWRENCE AVE 6045 S CHAMPLAIN AVE 6159 S RHODES AVE 5930 S LAFAYETTE AVE 349 W 60TH PL 326 W 58TH ST 6130 S EVANS AVE 5525 S HALSTED ST 5751 S UNION AVE | Owned by City | | RS-3 B3-3 RM-5 RS-2 B3-2 RT-4 PD 723 B1-3 B3-3 PD 723 PD 723 PD 723 RM-5 C1-2 RS-3 RM-5 C1-2 RS-3 RM-5 RM-5 RM-5 RM-5 RM-5 RM-5 RM-5 RM-5 | 20 NEW CITY 20 WOODLAWN 20 WASHINGTON PARK 20 ENGLEWOOD 20 WASHINGTON PARK 20 WOODLAWN 20 ENGLEWOOD 20 ENGLEWOOD 20 ENGLEWOOD | Verified Verified Verified Verified Unverified | 2/25/2000 - 10/28/1998 |
| 20-08-221-013-0000 20-15-422-027-0000 20-13-220-003-0000 20-23-102-008-0000 20-23-102-008-0000 20-23-108-010-0000 20-23-108-010-0000 20-23-108-010-0000 20-23-108-010-0000 20-23-106-038-0000 20-14-318-015-0000 20-14-317-009-0000 20-14-317-009-0000 20-16-415-004-0000 20-15-116-001-0000 20-15-312-025-0000 20-16-312-025-0000 20-16-312-03-0000 20-15-312-03-0000 20-15-312-03-0000 20-15-404-032-0000 20-15-404-032-0000 20-15-406-007-0000 20-15-406-007-0000 20-15-406-007-0000 20-15-414-026-0000 20-15-414-026-0000 20-15-414-026-0000 20-16-140-0000 20-16-140-0000 20-16-140-00000 20-16-140-0000 20-16-140-0000 20-16-140-0000 20-16-140-0000 20-16-140-0000 20-16-140-0000 20-16-140-0000 20-16-140-0000 20-16-140-0000 20-16-140-0000 20-16-140-0000 20-16-140-00000 20-16-11-007-0000 20-09-111-007-0000 20-09-111-007-0000 | 825 W 50TH PL 700 E 63RD ST 1403 E 65TH PL 6447 S KIMBARK AVE 6441 S COTTAGE GROVE AVE 6328 S GREENWOOD AVE 6328 S GREENWOOD AVE 6328 S GREENWOOD AVE 6315 S DREXEL AVE 8335 E 63RD ST 6300 S GREENWOOD AVE 1154 E 63RD ST 6300 S GREENWOOD AVE 6239 S KIMBARK AVE 6066 S STATE ST 6107 S STEWART AVE 5701 S INDIANA AVE 5841 S T STEWART AVE 5701 S INDIANA AVE 5845 S HALSTED ST 6145 S PRINCETON AVE 5801 S INDIANA AVE 6048 S ST LAWRENCE AVE 6048 S ST LAWRENCE AVE 6045 S CHAMPLAIN AVE 6159 S RHODES AVE 5300 S LAFAYETTE AVE 349 W 60TH PL 326 W 58TH ST 6130 S EVANS AVE 5525 S HALSTED ST 5751 S UNION AVE 5003 S ASHLAND AVE | Owned by City | | RS-3 B3-3 RM-5 RS-2 B3-2 RT-4 PD 723 B1-3 B3-3 PD 723 PD 723 PD 723 RM-5 C1-2 RS-3 RM-5 C1-2 RS-3 RM-5 RS-3 RM-5 B3-3 RM-5 B3-3 RM-5 B3-3 RM-5 B3-3 RM-5 B3-3 RM-5 B3-3 RM-5 B3-3 RM-5 B3-3 RM-5 B3-3 RM-5 B3-3 RM-5 B3-3 RM-5 B3-3 RM-5 B3-3 RM-5 B3-3 RM-5 B3-3 RM-5 B3-3 RM-5 B3-3 RM-5 B3-3 RM-5 B3-3 RM-5 B3-3 RM-5 B3-3 RM-5 B3-3 RM-5 B3-3 RM-5 B3-3 RM-5 B3-3 RM-5 B3-3 RM-5 B3-3 RM-5 B3-3 RM-5 B3-3 RM-5 B3-3 RM-5 B3-3 RM-5 B3-3 RM-5 B3-3 RM-5 B3-3 RM-5 B3-3 RM-5 B3-3 RM-5 B3-3 RM-5 B3-3 RM-5 B3-3 RM-5 B3-3 RM-5 B3-3 RM-5 B3-3 RM-5 B3-3 RM-5 B3-3 RM-5 B3-3 RM-5 B3-3 RM-5 B3-3 RM-5 B3-3 RM-5 B3-3 RM-5 B3-3 RM-5 B3-3 RM-5 B3-3 RM-5 B3-3 RM-5 B3-3 RM-5 B3-3 RM-5 B3-3 RM-5 B3-3 RM-5 B3-3 RM-5 B3-3 RM-5 RS-3 RS-3 RS-3 RS-3 RS-3 RS-3 RS-3 RS-3 | 20 NEW CITY 20 WOODLAWN 20 WASHINGTON PARK 20 ENGLEWOOD 20 PASHINGTON PARK 20 ENGLEWOOD 20 WASHINGTON PARK 20 ENGLEWOOD 20 WASHINGTON PARK 20 ENGLEWOOD 20 WASHINGTON PARK 20 WOODLAWN 20 ENGLEWOOD 20 NEW CITY 20 NEW CITY | Verified Verified Verified Unverified | 2/25/2000 - 10/28/1998 |
| 20-08-221-013-0000 20-15-422-027-0000 20-13-422-007-0000 20-23-212-016-0000 20-23-102-008-0000 20-23-106-043-0000 20-23-108-014-0000 20-23-108-03-0000 20-23-108-03-0000 20-23-106-038-0000 20-13-106-038-0000 20-14-318-015-0000 20-14-317-009-0000 20-16-415-0000 20-16-141-0000 20-16-141-0000 20-16-115-001-0000 20-15-116-001-0000 20-15-116-001-0000 20-15-116-001-0000 20-15-112-0000 20-16-148-004-0000 20-15-122-033-0000 20-15-406-007-0000 20-15-406-007-0000 20-16-419-004-0000 20-16-419-004-0000 20-16-419-004-0000 20-16-419-004-0000 20-16-100-008-0000 20-16-110-008-0000 20-16-114-021-0000 20-08-124-002-0000 20-09-111-007-0000 20-09-111-007-0000 20-09-111-007-0000 20-09-111-007-0000 20-09-111-007-0000 20-09-111-007-0000 20-09-111-007-0000 | 825 W 50TH PL 700 E 63RD ST 1403 E 65TH PL 6447 S KIMBARK AVE 6441 S COTTAGE GROVE AVE 6328 S GREENWOOD AVE 6328 S GREENWOOD AVE 6328 S GREENWOOD AVE 6315 S DRXELA AVE 833 E 63RD ST 6300 S GREENWOOD AVE 1154 E 63RD ST 6300 S GREENWOOD AVE 6236 S KIMBARK AVE 6066 S STATE ST 6107 S STEWART AVE 5701 S INDIANA AVE 5624 S EMERALD AVE 5845 S HALSTED ST 6255 S STATE ST 325 W 61ST ST 6145 S PRINCETON AVE 5801 S INDIANA AVE 6041 S EBERHART AVE 6048 S ST LAWRENCE AVE 6049 S ST LAWRENCE AVE 5930 S LAFAYETTE AVE 349 W 60TH PL 326 W 58TH ST 6130 S EVANS AVE 5525 S HALSTED ST 5751 S UNION AVE 5003 S ASHLAND AVE 4947 S HALSTED ST 5751 S UNION AVE 5003 S ASHLAND AVE 4947 S HALSTED ST 752 W 507P PL 5121 S ELIZABETH ST | Owned by City | | RS-3 B3-3 RM-5 RS-2 B3-2 RT-4 PD 723 B1-3 B3-3 PD 723 PD 723 PD 723 RM-5 C1-2 RS-3 RM-5 RS-3 RM-5 RS-3 RM-5 RM-5 RM-5 RM-5 RM-5 RS-3 RM-5 RM-5 RS-3 RM-5 RM-5 RM-5 RM-5 RM-5 RM-5 RM-5 RM-5 | 20 NEW CITY 20 WOODLAWN 20 WASHINGTON PARK 20 ENGLEWOOD 20 WOODLAWN 20 WOODLAWN 20 WOODLAWN 20 WOODLAWN 20 WOODLAWN 20 FINGLEWOOD 20 ENGLEWOOD 20 ENGLEW | Verified Verified Verified Unverified | 2/25/2000 - 10/28/1998 |
| 20-08-221-013-0000 20-15-422-027-0000 20-15-422-027-0000 20-23-212-016-0000 20-23-102-008-0000 20-23-102-008-0000 20-23-108-014-0000 20-23-104-003-0000 20-23-104-003-0000 20-23-104-038-0000 20-14-110-038-0000 20-14-117-009-0000 20-14-412-020-0000 20-16-415-004-0000 20-15-116-001-0000 20-16-116-001-0000 20-16-120-009-0000 20-16-120-009-0000 20-16-120-009-0000 20-15-120-033-0000 20-15-120-033-0000 20-15-404-032-0000 20-15-404-032-0000 20-15-414-032-0000 20-15-414-032-0000 20-15-414-032-0000 20-15-414-032-0000 20-15-414-032-0000 20-15-414-032-0000 20-16-418-004-0000 20-16-418-004-0000 20-16-418-004-0000 20-16-418-004-0000 20-16-418-004-0000 20-16-418-004-0000 20-16-418-004-0000 20-16-418-004-0000 20-16-418-004-0000 20-16-418-004-0000 20-16-418-004-0000 20-16-114-021-0000 20-08-114-007-0000 20-09-111-007-0000 20-08-307-011-0000 20-08-307-011-0000 | 825 W 50TH PL 700 E 63RD ST 1403 E 65TH PL 6447 S KIMBARK AVE 6441 S COTTAGE GROVE AVE 6328 S GREENWOOD AVE 6328 S GREENWOOD AVE 6328 S GREENWOOD AVE 6315 S DREXEL AVE 835 E 63RD ST 6300 S GREENWOOD AVE 1154 E 63RD ST 6239 S GREENWOOD AVE 1154 E 63RD ST 6239 S GREENWOOD AVE 154 E 63RD ST 6239 S GREENWOOD AVE 6236 S KIMBARK AVE 6066 S STATE ST 6107 S STEWART AVE 5701 S INDIANA AVE 5624 S EMRALD AVE 5845 S HALSTED ST 6255 S STATE ST 325 W 61ST ST 6145 S PRINCETON AVE 5801 S INDIANA AVE 6041 S EBERHART AVE 6048 S ST LAWRENCE AVE 6048 S ST LAWRENCE AVE 6048 S ST LAWRENCE AVE 6049 S GOTOP PL 326 W 58TH ST 6130 S EVANS AVE 5525 S HALSTED ST 5751 S UNION AVE 6003 S CHANDPLAIN AVE 6159 S RHODES AVE 5930 S LAFAVETTE AVE 349 W 60TH PL 326 W 58TH ST 6130 S EVANS AVE 5525 S HALSTED ST 5751 S UNION AVE 6003 S CHAND AVE 4947 S HALSTED ST 742 W 50TH PL 5121 S ELIZABETH ST | Owned by City | | RS-3 B3-3 RM-5 RS-2 B3-2 RT-4 PD 723 B1-3 B3-3 PD 723 PD 723 RM-5 C1-2 RS-3 RM-5 C1-2 RS-3 RM-5 RM-5 RM-5 RM-5 RM-5 RM-5 RM-5 RM-5 | 20 NEW CITY 20 WOODLAWN 20 WASHINGTON PARK 20 ENGLEWOOD 20 WASHINGTON PARK 20 WOODLAWN 20 ENGLEWOOD 20 NEW CITY | Verified Verified Verified Unverified | 2/25/2000 - 10/28/1998 |
| 20-08-221-013-0000 20-15-422-027-0000 20-13-220-003-0000 20-23-212-016-0000 20-23-102-008-0000 20-23-102-008-0000 20-23-108-014-0000 20-23-104-003-0000 20-23-104-003-0000 20-23-106-038-0000 20-14-318-015-0000 20-14-318-015-0000 20-14-317-009-0000 20-16-415-004-0000 20-15-116-001-0000 20-15-116-001-0000 20-15-312-025-0000 20-16-312-025-0000 20-16-312-03-0000 20-15-312-03-0000 20-15-312-03-0000 20-15-312-03-0000 20-15-404-032-0000 20-15-404-032-0000 20-15-404-032-0000 20-15-404-032-0000 20-15-414-026-0000 20-15-414-026-0000 20-15-414-026-0000 20-15-414-026-0000 20-16-100-008-0000 20-15-114-021-0000 20-16-110-0000 20-16-110-0000 20-16-110-0000 20-16-110-0000 20-16-110-0000 20-16-110-0000 20-16-110-0000 20-16-110-0000 20-09-111-007-0000 20-09-111-007-0000 20-08-307-011-00000 20-08-307-011-00000 20-08-307-011-00000 20-08-307-011-00000 20-08-307-011-00000 20-08-307-011-00000 20-08-307-011-00000 20-08-307-011-00000 20-08-307-011-00000 20-08-307-011-00000 20-08-307-011-00000 20-08-307-011-00000 | 825 W 50TH PL 700 E 63RD ST 1403 E 65TH PL 6447 S KIMBARK AVE 6441 S COTTAGE GROVE AVE 6328 S GREENWOOD AVE 6328 S GREENWOOD AVE 6328 S GREENWOOD AVE 6315 S DREXEL AVE 833 E 63RD ST 6300 S GREENWOOD AVE 1154 E 63RD ST 6300 S GREENWOOD AVE 6239 S KIMBARK AVE 6066 S STATE ST 6107 S STEWART AVE 5701 S INDIANA AVE 5624 S EMBRALD AVE 5845 S HALSTED ST 6255 S STATE ST 325 W 61ST ST 6145 S PRINCETON AVE 5801 S INDIANA AVE 6041 S EBERHART AVE 6048 S ST LAWRENCE AVE 6048 S ST LAWRENCE AVE 6045 S CHAMPLAIN AVE 6159 S RHODES AVE 5390 S LAFAYETTE AVE 349 W 60TH PL 326 W 58TH ST 6130 S EVANS AVE 5525 S HALSTED ST 5751 S UNION AVE 5033 S ASHLAND AVE 4947 S HALSTED ST 742 W 50TH PL 5121 S ELIZABETH ST 5123 S ELIZABETH ST 5123 S ELIZABETH ST 5123 S ELIZABETH ST | Owned by City | | RS-3 B3-3 RM-5 RS-2 B3-2 RT-4 PD 723 B1-3 B3-3 PD 723 RM-5 C1-2 RS-3 RM-5 C1-2 RS-3 RM-5 B3-3 RM-5 B3-3 RM-5 B3-3 RM-5 B3-3 RM-5 B3-3 RM-5 B3-3 RM-5 B3-3 RM-5 B3-3 RM-5 B3-3 RM-5 B3-3 RM-5 B3-3 RM-5 B3-3 RM-5 B3-3 RM-5 B3-3 RM-5 B3-3 RM-5 B3-3 RM-5 B3-3 RM-5 B3-3 RM-5 B3-3 RM-5 B3-3 RM-5 B3-3 RM-5 B3-3 RM-5 B3-3 RM-5 B3-3 RM-5 B3-3 RM-5 B3-3 RM-5 B3-3 RM-5 B3-3 RM-5 B3-3 RM-5 B3-3 RM-5 B3-3 RM-5 B3-3 RM-5 B3-3 RM-5 B3-3 RM-5 B3-3 RM-5 B3-3 RM-5 B3-3 RM-5 B3-3 RM-5 B3-3 RM-5 B3-3 RM-5 B3-3 RM-5 B3-3 RM-5 B3-3 RM-5 B3-3 RM-5 B3-3 RM-5 B3-3 RM-5 B3-3 RM-5 B3-3 RM-5 B3-3 RM-5 B3-3 RM-5 B3-3 RM-5 B3-3 RM-5 B3-3 RM-5 B3-3 RM-5 B3-3 RM-5 RM-5 B3-3 RM-5 RM-5 RM-5 RM-5 RM-5 RM-5 RM-5 RM-5 | 20 NEW CITY 20 WOODLAWN 20 WASHINGTON PARK 20 ENGLEWOOD 20 ENGLEWOOD 20 ENGLEWOOD 20 ENGLEWOOD 20 WASHINGTON PARK 20 ENGLEWOOD 20 WASHINGTON PARK 20 ENGLEWOOD 20 WASHINGTON PARK 20 WOODLAWN 20 ENGLEWOOD 20 NEW CITY | Verified Verified Verified Unverified | 2/25/2000 - 10/28/1998 |
| 20-08-221-013-0000 20-15-422-027-0000 20-13-422-003-0000 20-23-212-016-0000 20-23-102-008-0000 20-23-106-043-0000 20-23-108-014-0000 20-23-108-03-0000 20-23-108-03-0000 20-23-106-038-0000 20-13-106-038-0000 20-14-318-015-0000 20-14-317-009-0000 20-16-415-0000 20-16-141-0000 20-16-141-0000 20-16-115-001-0000 20-15-116-001-0000 20-15-116-001-0000 20-15-116-001-0000 20-15-112-0000 20-16-148-004-0000 20-15-122-033-0000 20-15-408-007-0000 20-15-408-007-0000 20-15-410-018-0000 20-16-419-004-0000 20-16-419-004-0000 20-16-419-004-0000 20-16-110-008-0000 20-16-110-008-0000 20-16-114-021-0000 20-08-124-002-0000 20-09-111-007-00000 20-09-011-007-00000 20-08-307-011-0000 20-08-307-011-0000 20-08-307-011-0000 20-08-307-011-0000 20-08-307-011-0000 20-08-307-011-0000 20-08-307-011-00000 20-08-307-011-00000 20-08-307-011-00000 20-08-307-011-00000 20-08-307-011-00000 20-08-307-011-00000 20-08-307-011-00000 20-08-307-011-00000 20-08-307-011-00000 20-08-307-011-00000 20-08-307-011-00000 20-08-307-011-00000 20-08-307-011-00000 | 825 W 50TH PL 700 E 63RD ST 1403 E 65TH PL 6447 S KIMBARK AVE 6441 S COTTAGE GROVE AVE 6328 S GREENWOOD AVE 6328 S GREENWOOD AVE 6328 S GREENWOOD AVE 6315 S DREXEL AVE 833 E 63RD ST 6300 S GREENWOOD AVE 1154 E 63RD ST 6300 S GREENWOOD AVE 6236 S KIMBARK AVE 6066 S STATE ST 6107 S STEWART AVE 5701 S INDIANA AVE 5624 S EMERALD AVE 5845 S HALSTED ST 6255 S STATE ST 325 W 61ST ST 645 S PRINCETON AVE 5801 S INDIANA AVE 6041 S EBERHART AVE 6041 S EBERHART AVE 6048 S ST LAWRENCE AVE 6048 S ST LAWRENCE AVE 6049 S STATE ST 329 W 60TH PL 326 W 58TH ST 6150 S C HAMPLAIN AVE 6159 S RHODES AVE 5525 S HALSTED ST 5751 S UNION AVE 5003 S ASHLAND AVE 5003 S ASHLAND AVE 5003 S ASHLAND AVE 5003 S ASHLAND AVE 5121 S ELIZABETH ST 5123 S ELIZABETH ST 5123 S ELIZABETH ST 5121 S ELIZABETH ST 5121 S ELIZABETH ST 51204 W 52ND ST | Owned by City | | RS-3 B3-3 RM-5 RS-2 B3-2 RT-4 PD 723 B1-3 B3-3 PD 723 PD 723 RM-5 RM-5 RM-5 RM-5 RM-5 RS-3 RM-5 RS-3 RM-5 RM-5 RM-5 RM-5 RM-5 RS-3 RM-5 RS-3 RM-5 RM-5 RM-5 RM-5 RM-5 RM-5 RM-5 RM-5 | 20 NEW CITY 20 WOODLAWN 20 WASHINGTON PARK 20 ENGLEWOOD 20 WOODLAWN 20 WOODLAWN 20 WOODLAWN 20 WOODLAWN 20 WOODLAWN 20 FORGLEWOOD 20 ENGLEWOOD 20 | Verified Verified Verified Unverified | 2/25/2000 - 10/28/1998 |
| 20-08-221-013-0000 20-15-422-027-0000 20-13-220-003-0000 20-23-212-016-0000 20-23-102-008-0000 20-23-106-043-0000 20-23-108-014-0000 20-23-104-003-0000 20-23-104-003-0000 20-23-104-038-0000 20-13-10-038-0000 20-14-11-038-0000 20-14-11-0000 20-14-11-0000 20-16-14-0000 20-16-11-0000 20-16-11-0000 20-16-120-0000 20-16-120-0000 20-16-120-0000 20-16-120-0000 20-16-120-0000 20-16-120-0000 20-16-120-0000 20-16-120-0000 20-16-120-0000 20-16-120-0000 20-16-120-0000 20-16-120-0000 20-16-120-0000 20-16-120-0000 20-15-404-032-0000 20-15-404-032-0000 20-15-414-012-0000 20-16-405-046-0000 20-16-405-046-0000 20-16-405-046-0000 20-16-114-021-0000 20-16-114-021-0000 20-16-114-021-0000 20-16-114-021-0000 20-16-114-021-0000 20-08-307-011-0000 20-08-307-011-0000 20-08-307-013-0000 20-15-110-027-0000 20-08-307-013-0000 20-08-307-013-0000 20-08-307-013-0000 20-08-307-013-0000 20-08-307-013-0000 20-08-307-013-0000 | 825 W 50TH PL 700 E 63RD ST 1403 E 65TH PL 6447 S KIMBARK AVE 6441 S COTTAGE GROVE AVE 6328 S GREENWOOD AVE 6328 S GREENWOOD AVE 6328 S GREENWOOD AVE 6328 S GREENWOOD AVE 154 E 63RD ST 6300 S GREENWOOD AVE 154 E 63RD ST 6239 S GREENWOOD AVE 6236 S KIMBARK AVE 6066 S STATE ST 6107 S STEWART AVE 5701 S INDIANA AVE 5701 S INDIANA AVE 5845 S HALSTED ST 6255 S STATE ST 325 W 61ST ST 6145 S PRINCETON AVE 5801 S INDIANA AVE 6041 S EBERHART AVE 6048 S C TAMPRINCE AVE 6049 W 607H PL 326 W 58TH ST 6130 S EVANS AVE 5525 S HALSTED ST 7571 S UNION AVE 5003 S ASHLAND AVE 4047 S HALSTED ST 742 W 507H PL 5121 S ELIZABETH ST 5123 S ELIZABETH ST 5123 S ELIZABETH ST 5124 S ELIZABETH ST 5124 S ELIZABETH ST | Owned by City | | RS-3 B3-3 RM-5 RS-2 B3-2 RT-4 PD 723 B1-3 B3-3 PD 723 PD 723 RM-5 C1-2 RS-3 RM-5 C1-2 RS-3 RM-5 RM-5 RS-3 RM-5 RS-3 RM-5 RS-3 RM-5 RS-3 RM-5 RS-3 RM-5 RM-5 RS-3 RM-5 RM-5 RS-3 RM-5 RM-5 RM-5 RM-5 RM-5 RM-5 RM-5 RM-5 | 20 NEW CITY 20 WOODLAWN 20 WASHINGTON PARK 20 ENGLEWOOD 20 WASHINGTON PARK 20 WOODLAWN 20 ENGLEWOOD 20 ENG | Verified Verified Verified Unverified | 2/25/2000 - 10/28/1998 |
| 20-08-221-013-0000 20-15-422-027-0000 20-13-220-003-0000 20-23-102-008-0000 20-23-102-008-0000 20-23-106-043-0000 20-23-108-010-0000 20-23-104-003-0000 20-23-104-003-0000 20-23-106-038-0000 20-14-318-015-0000 20-14-318-015-0000 20-14-318-015-0000 20-14-317-009-0000 20-16-415-004-0000 20-15-116-001-0000 20-15-116-001-0000 20-15-312-025-0000 20-16-312-025-0000 20-15-312-025-0000 20-15-418-004-0000 20-15-404-032-0000 20-15-404-032-0000 20-15-404-032-0000 20-15-404-032-0000 20-15-414-026-0000 20-15-414-026-0000 20-15-414-026-0000 20-15-414-026-0000 20-16-100-008-0000 20-15-112-028-0000 20-15-112-028-0000 20-15-313-03-03-03-03-03-03-03-03-03-03-03-03-03 | 825 W 50TH PL 700 E 63RD ST 1403 E 65TH PL 6447 S KIMBARK AVE 6441 S COTTAGE GROVE AVE 6328 S GREENWOOD AVE 6328 S GREENWOOD AVE 6328 S GREENWOOD AVE 6328 S GREENWOOD AVE 6315 S DREXEL AVE 8335 E 63RD ST 6300 S GREENWOOD AVE 1154 E 63RD ST 6300 S GREENWOOD AVE 6239 S KIMBARK AVE 6066 S STATE ST 6107 S STEWART AVE 5701 S INDIANA AVE 5624 S EMBRALD AVE 5845 S HALSTED ST 6255 S STATE ST 325 W 61ST ST 6145 S PRINCETON AVE 5801 S INDIANA AVE 6041 S EBERHART AVE 6048 S ST LAWRENCE AVE 6048 S ST LAWRENCE AVE 6045 S CHAMPLAIN AVE 5325 W 61ST ST 5130 S CHAMPLAIN AVE 5326 W 61ST FS 515 S LINDES AVE 5330 S LAFAYETTE AVE 349 W 60TH PL 326 W 58TH ST 6130 S EVANS AVE 5525 S HALSTED ST 5751 S UNION AVE 5033 S ASHLAND AVE 4947 S HALSTED ST 742 W 50TH PL 5121 S ELIZABETH ST 1224 S ELIZABETH ST 1226 V SAND ST | Owned by City | | RS-3 B3-3 RM-5 RS-2 B3-2 RT-4 PD 723 B1-3 B3-3 PD 723 RM-5 C1-2 RS-3 RM-5 C1-2 RS-3 RM-5 B3-3 RM-5 B3-3 RM-5 B3-3 RM-5 B3-3 RM-5 B3-3 RM-5 B3-3 RM-5 B3-3 RM-5 B3-3 RM-5 B3-3 RM-5 B3-3 RM-5 B3-3 RM-5 B3-3 RM-5 B3-3 RM-5 B3-3 RM-5 B3-3 RM-5 B3-3 RM-5 B3-3 RM-5 B3-3 RM-5 B3-3 RM-5 B3-3 RM-5 B3-3 RM-5 B3-3 RM-5 B3-3 RM-5 B3-3 RM-5 B3-3 RM-5 B3-3 RM-5 B3-3 RM-5 B3-3 RM-5 B3-3 RM-5 B3-3 RM-5 B3-3 RM-5 B3-3 RM-5 B3-3 RM-5 B3-3 RM-5 B3-3 RM-5 B3-3 RM-5 B3-3 RM-5 B3-3 RM-5 B3-3 RM-5 B3-3 RM-5 RM-5 RM-5 RM-5 RM-5 RM-5 RM-5 RM-5 | 20 NEW CITY 20 WOODLAWN 20 WASHINGTON PARK 20 ENGLEWOOD 20 ENGLEWOOD 20 ENGLEWOOD 20 ENGLEWOOD 20 WASHINGTON PARK 20 ENGLEWOOD 20 WASHINGTON PARK 20 WOODLAWN 20 ENGLEWOOD 20 PINGLEWOOD 20 PINGLEWOOD 20 PINGLEWOOD 20 PINGLEWOOD 20 PINGLEWOOD 20 NEW CITY | Verified Verified Verified Unverified | 2/25/2000 - 10/28/1998 |
| 20-08-221-013-0000 20-15-422-027-0000 20-13-422-007-0000 20-23-212-016-0000 20-23-102-008-0000 20-23-106-043-0000 20-23-108-014-0000 20-23-108-03-0000 20-23-108-03-0000 20-23-108-03-0000 20-23-108-038-0000 20-13-131-039-0000 20-14-117-009-0000 20-14-117-009-0000 20-16-14-007-0000 20-16-14-007-0000 20-15-116-001-0000 20-15-116-001-0000 20-15-116-001-0000 20-15-116-001-0000 20-15-116-001-0000 20-15-116-001-0000 20-15-116-001-0000 20-15-116-001-0000 20-15-116-001-0000 20-15-116-001-0000 20-15-116-001-0000 20-15-406-007-0000 20-15-406-007-0000 20-16-409-004-0000 20-16-110-008-0000 20-16-110-008-0000 20-16-114-021-0000 20-09-111-007-0000 20-08-307-011-0000 20-08-307-011-0000 20-08-307-011-0000 20-08-307-011-0000 20-08-13-038-0000 20-15-310-027-0000 20-08-13-038-0000 20-15-310-027-0000 20-08-13-038-0000 20-15-100-014-0000 | 825 W 50TH PL 700 E 63RD ST 1403 E 65TH PL 6447 S KIMBARK AVE 6441 S COTTAGE GROVE AVE 6328 S GREENWOOD AVE 6328 S GREENWOOD AVE 6328 S GREENWOOD AVE 6315 S DREXEL AVE 833 E 63RD ST 6300 S GREENWOOD AVE 1154 E 63RD ST 6300 S GREENWOOD AVE 6236 S KIMBARK AVE 6066 S STATE ST 6107 S STEWART AVE 5701 S INDIANA AVE 5624 S EMERALD AVE 5845 S HALSTED ST 6255 S STATE ST 325 W 61ST ST 641 S EMERALD AVE 5801 S INDIANA AVE 6041 S EMERALD AVE 5801 S S TATE ST 325 W 61ST ST 6145 S PRINCETON AVE 5801 S INDIANA AVE 6041 S EBERHART AVE 6048 S ST LAWRENCE AVE 6048 S ST LAWRENCE AVE 6048 S ST LAWRENCE AVE 6049 S ST LAWRENCE AVE 5930 S LAFAYETTE AVE 349 W 60TH PL 326 W 58TH ST 6130 S EVANS AVE 5525 S HALSTED ST 5751 S UNION AVE 5003 S ASHLAND AVE 4947 S HALSTED ST 1242 W 527N D T 5123 S ELIZABETH ST 5123 S ELIZABETH ST 5123 S ELIZABETH ST 5124 S CALUMET AVE 4830 S THROOP ST 5520 S WABASH AVE | Owned by City | | RS-3 B3-3 RM-5 RS-2 B3-2 RT-4 PD 723 B1-3 B3-3 PD 723 PD 723 RM-5 RM-5 RM-5 RM-5 RM-5 RS-3 RM-5 RS-3 RM-5 RM-5 RM-5 RM-5 RM-5 RS-3 RM-5 RS-3 RM-5 RM-5 RM-5 RM-5 RM-5 RM-5 RM-5 RM-5 | 20 NEW CITY 20 WOODLAWN 20 WASHINGTON PARK 20 ENGLEWOOD 20 WASHINGTON PARK 20 ENGLEWOOD 20 ENGLEWOOD 20 ENGLEWOOD 20 WASHINGTON PARK 20 ENGLEWOOD 20 WOODLAWN 20 WOODLAWN 20 WOODLAWN 20 WOODLAWN 20 WOODLAWN 20 FINGLEWOOD 20 ENGLEWOOD 20 ENGLE | Verified Verified Verified Unverified | 2/25/2000 - 10/28/1998 |
| 20-08-221-013-0000 20-15-422-027-0000 20-13-220-003-0000 20-23-212-016-0000 20-23-102-008-0000 20-23-106-043-0000 20-23-108-014-0000 20-23-108-014-0000 20-23-108-014-0000 20-23-106-038-0000 20-13-10-039-0000 20-14-117-009-0000 20-14-412-020-0000 20-16-415-004-0000 20-16-415-004-0000 20-16-116-001-0000 20-16-120-009-0000 20-16-120-009-0000 20-16-120-009-0000 20-15-12-023-0000 20-15-12-03-0000 20-15-12-03-0000 20-15-141-018-0000 20-15-404-032-0000 20-15-404-032-0000 20-15-414-026-0000 20-16-418-004-0000 20-16-418-004-0000 20-16-419-004-0000 20-16-419-004-0000 20-16-419-004-0000 20-16-419-004-0000 20-16-419-004-0000 20-16-419-004-0000 20-16-419-004-0000 20-16-419-004-0000 20-16-419-004-0000 20-16-114-021-0000 20-08-307-011-0000 20-08-307-011-0000 20-08-307-013-0000 20-08-307-013-0000 20-15-110-017-00000 20-08-307-013-0000 20-15-110-017-00000 20-08-307-013-0000 20-15-110-018-0000 20-15-110-018-0000 20-15-110-018-0000 20-15-110-018-0000 20-15-110-018-0000 20-15-100-018-0000 20-15-100-018-0000 20-15-100-018-0000 | 825 W 50TH PL 700 E 63RD ST 1403 E 65TH PL 6447 S KIMBARK AVE 6441 S COTTAGE GROVE AVE 6328 S GREENWOOD AVE 6328 S GREENWOOD AVE 6328 S GREENWOOD AVE 6328 S GREENWOOD AVE 1531 S DREXEL AVE 835 E 63RD ST 6300 S GREENWOOD AVE 154 E 63RD ST 6239 S GREENWOOD AVE 154 E 63RD ST 6239 S GREENWOOD AVE 154 E 63RD ST 6239 S GREENWOOD AVE 6236 S KIMBARK AVE 6066 S STATE ST 6107 S STEWART AVE 5701 S INDIANA AVE 5624 S EMRABLO AVE 5845 S HALSTED ST 6255 S STATE ST 325 W 61ST ST 6145 S PRINCETON AVE 5801 S INDIANA AVE 6041 S EBERHART AVE 6048 S ST LAWRENCE AVE 6048 S C LAWRENCE AVE 6048 S C LAWRENCE AVE 6048 S ST LAWRENCE AVE 6048 S ST LAWRENCE AVE 6048 S C LAWRENCE AVE 6048 S ST LAWRENCE AVE 6049 W 607H PL 326 W 58TH ST 6130 S EVANS AVE 5252 S HALSTED ST 7751 S UNION AVE 5003 S ASHLAND AVE 6049 S FIT PL 5121 S ELIZABETH ST 1224 W 507H PL 5121 S ELIZABETH ST 1224 E SIZABETH ST 1253 S EUZABETH ST 5123 S EUZABETH ST 5124 S EUZABETH ST 5125 S WABASH AVE 5538 S WABASH AVE 5538 S WABASH AVE 5538 S WABASH AVE | Owned by City | | RS-3 B3-3 RM-5 RS-2 B3-2 RT-4 PD 723 B1-3 B3-3 PD 723 PD 723 RM-5 C1-2 RS-3 RM-5 C1-2 RS-3 RM-5 RM-5 RM-5 RS-3 RM-5 RM-5 RS-3 RM-5 RS-3 RM-5 RM-5 RM-5 RM-5 RM-5 RM-5 RM-5 RM-5 | 20 NEW CITY 20 WOODLAWN 20 WASHINGTON PARK 20 ENGLEWOOD 20 ENGLEWOOD 20 ENGLEWOOD 20 ENGLEWOOD 20 ENGLEWOOD 20 ENGLEWOOD 20 WASHINGTON PARK 20 WOODLAWN 20 ENGLEWOOD 2 | Verified Verified Verified Unverified | 2/25/2000 - 10/28/1998 |
| 20-08-221-013-0000 20-15-422-027-0000 20-13-422-007-0000 20-23-212-016-0000 20-23-102-008-0000 20-23-106-043-0000 20-23-108-014-0000 20-23-108-03-0000 20-23-108-03-0000 20-23-108-03-0000 20-23-108-038-0000 20-13-131-039-0000 20-14-117-009-0000 20-14-117-009-0000 20-16-14-007-0000 20-16-14-007-0000 20-15-116-001-0000 20-15-116-001-0000 20-15-116-001-0000 20-15-116-001-0000 20-15-116-001-0000 20-15-116-001-0000 20-15-116-001-0000 20-15-116-001-0000 20-15-116-001-0000 20-15-116-001-0000 20-15-116-001-0000 20-15-406-007-0000 20-15-406-007-0000 20-16-409-004-0000 20-16-110-008-0000 20-16-110-008-0000 20-16-114-021-0000 20-09-111-007-0000 20-08-307-011-0000 20-08-307-011-0000 20-08-307-011-0000 20-08-307-011-0000 20-08-13-038-0000 20-15-310-027-0000 20-08-13-038-0000 20-15-310-027-0000 20-08-13-038-0000 20-15-100-014-0000 | 825 W 50TH PL 700 E 63RD ST 1403 E 65TH PL 6447 S KIMBARK AVE 6441 S COTTAGE GROVE AVE 6328 S GREENWOOD AVE 6328 S GREENWOOD AVE 6328 S GREENWOOD AVE 6328 S GREENWOOD AVE 6315 S DREXEL AVE 8335 E 63RD ST 6300 S GREENWOOD AVE 1154 E 63RD ST 6300 S GREENWOOD AVE 6239 S GREENWOOD AVE 6236 S KIMBARK AVE 6066 S STATE ST 6107 S STEWART AVE 5701 S INDIANA AVE 5624 S EMBRALD AVE 5845 S HALSTED ST 6255 S STATE ST 325 W 61ST ST 6145 S PRINCETON AVE 5801 S INDIANA AVE 6041 S EBERHART AVE 6048 S ST LAWRENCE AVE 6048 S ST LAWRENCE AVE 6048 S ST LAWRENCE AVE 6045 S CHAMPLAIN AVE 6159 S R HODES AVE 5930 S LAFAYETTE AVE 349 W 60TH PL 326 W 58TH ST 6130 S EVANS AVE 5525 S HALSTED ST 5751 S UNION AVE 5033 S ASHLAND AVE 4947 S HALSTED ST 742 W 50TH PL 5121 S ELIZABETH ST 1224 S ELIZABETH ST 1224 S ELIZABETH ST 1224 S SURBASH AVE 5538 S WABASH AVE 5538 S WABASH AVE 5538 S WABASH AVE 5526 S LAFLIN ST | Owned by City | | RS-3 B3-3 RM-5 RS-2 B3-2 RT-4 PD 723 B1-3 B3-3 PD 723 PD 723 RM-5 RM-5 RM-5 RM-5 RM-5 RS-3 RM-5 RS-3 RM-5 RM-5 RM-5 RM-5 RM-5 RS-3 RM-5 RS-3 RM-5 RM-5 RM-5 RM-5 RM-5 RM-5 RM-5 RM-5 | 20 NEW CITY 20 WOODLAWN 20 WASHINGTON PARK 20 ENGLEWOOD 20 ENGLEWOOD 20 ENGLEWOOD 20 ENGLEWOOD 20 WASHINGTON PARK 20 ENGLEWOOD 20 WASHINGTON PARK 20 ENGLEWOOD 20 WASHINGTON PARK 20 WOODLAWN 20 ENGLEWOOD 20 NEW CITY 20 WASHINGTON PARK 20 NEW CITY | Verified Verified Verified Unverified | 2/25/2000 - 10/28/1998 |
| 20-08-221-013-0000 20-15-422-027-0000 20-13-220-003-0000 20-23-102-008-0000 20-23-102-008-0000 20-23-104-003-0000 20-23-104-003-0000 20-23-104-003-0000 20-23-104-003-0000 20-23-104-003-0000 20-14-138-015-0000 20-14-138-015-0000 20-14-137-009-0000 20-14-1412-020-0000 20-16-141-004-0000 20-15-116-001-0000 20-15-116-001-0000 20-15-116-001-0000 20-15-122-033-0000 20-15-122-033-0000 20-15-122-033-0000 20-15-404-032-0000 20-15-404-032-0000 20-15-404-032-0000 20-15-404-032-0000 20-15-404-032-0000 20-15-414-026-0000 20-15-414-026-0000 20-15-414-026-0000 20-15-141-018-0000 20-15-141-018-0000 20-15-141-018-0000 20-15-141-018-0000 20-15-141-018-0000 20-15-141-018-0000 20-15-141-018-0000 20-15-141-018-0000 20-15-100-018-0000 20-08-307-011-0000 20-08-307-011-0000 20-08-307-013-0000 20-15-100-014-0000 20-15-100-018-0000 20-15-100-018-0000 20-15-100-018-0000 20-15-100-018-0000 20-15-100-018-0000 20-15-100-018-0000 20-15-100-018-0000 20-15-100-018-0000 20-15-100-018-0000 20-15-100-018-0000 20-15-100-018-0000 20-15-100-018-0000 20-15-100-018-0000 20-15-100-018-0000 20-15-100-018-0000 20-15-100-018-0000 20-15-100-018-0000 20-15-100-018-0000 20-15-100-018-0000 20-15-100-018-0000 20-15-100-018-0000 20-15-100-018-0000 20-15-100-018-0000 20-15-100-018-0000 20-15-100-018-0000 20-15-100-018-0000 20-15-100-018-0000 20-15-100-018-0000 20-15-100-018-0000 20-15-100-018-0000 20-15-100-018-0000 20-15-100-018-0000 | 825 W 50TH PL 700 E 63RD ST 1403 E 65TH PL 6447 S KIMBARK AVE 6441 S COTTAGE GROVE AVE 6328 S GREENWOOD AVE 6328 S GREENWOOD AVE 6328 S GREENWOOD AVE 6328 S GREENWOOD AVE 1531 S DREXEL AVE 835 E 63RD ST 6300 S GREENWOOD AVE 154 E 63RD ST 6239 S GREENWOOD AVE 154 E 63RD ST 6239 S GREENWOOD AVE 154 E 63RD ST 6239 S GREENWOOD AVE 6236 S KIMBARK AVE 6066 S STATE ST 6107 S STEWART AVE 5701 S INDIANA AVE 5624 S EMRABLO AVE 5845 S HALSTED ST 6255 S STATE ST 325 W 61ST ST 6145 S PRINCETON AVE 5801 S INDIANA AVE 6041 S EBERHART AVE 6048 S ST LAWRENCE AVE 6048 S C LAWRENCE AVE 6048 S C LAWRENCE AVE 6048 S ST LAWRENCE AVE 6048 S ST LAWRENCE AVE 6048 S C LAWRENCE AVE 6048 S ST LAWRENCE AVE 6049 W 607H PL 326 W 58TH ST 6130 S EVANS AVE 5252 S HALSTED ST 7751 S UNION AVE 5003 S ASHLAND AVE 6049 S FIT PL 5121 S ELIZABETH ST 1224 W 507H PL 5121 S ELIZABETH ST 1224 E SIZABETH ST 1253 S EUZABETH ST 5123 S EUZABETH ST 5124 S EUZABETH ST 5125 S WABASH AVE 5538 S WABASH AVE 5538 S WABASH AVE 5538 S WABASH AVE | Owned by City | | RS-3 B3-3 RM-5 RS-2 B3-2 RT-4 PD 723 B1-3 B3-3 PD 723 RM-5 C1-2 RS-3 RM-5 C1-2 RS-3 RM-5 B3-3 RM-5 B3-3 RM-5 B3-3 RM-5 B3-3 RM-5 B3-3 RM-5 B3-3 RM-5 B3-3 RM-5 B3-3 RM-5 B3-3 RM-5 B3-3 RM-5 B3-3 RM-5 B3-3 RM-5 B3-3 RM-5 B3-3 RM-5 B3-3 RM-5 B3-3 RM-5 B3-3 RM-5 RM-5 RM-5 RM-5 B3-3 RM-5 B3-3 RM-5 B3-3 RM-5 B3-3 RM-5 B3-3 RM-5 B3-3 RM-5 B3-3 RM-5 B3-3 RM-5 B3-3 RM-5 RM-5 RM-5 RM-5 RM-5 RM-5 RM-5 RM-5 | 20 NEW CITY 20 WOODLAWN 20 WASHINGTON PARK 20 ENGLEWOOD 20 ENGLEWOOD 20 ENGLEWOOD 20 ENGLEWOOD 20 ENGLEWOOD 20 ENGLEWOOD 20 WASHINGTON PARK 20 WOODLAWN 20 ENGLEWOOD 2 | Verified Verified Verified Unverified | 2/25/2000 - 10/28/1998 |
| 20-08-221-013-0000 20-15-422-027-0000 20-15-422-027-0000 20-23-212-016-0000 20-23-102-008-0000 20-23-102-008-0000 20-23-108-014-0000 20-23-104-003-0000 20-23-104-003-0000 20-23-104-003-0000 20-23-104-003-0000 20-13-104-038-0000 20-14-317-009-0000 20-14-412-020-0000 20-16-415-004-0000 20-16-415-004-0000 20-16-116-0059-0000 20-16-120-009-0000 20-16-120-009-0000 20-16-120-009-0000 20-16-418-004-0000 20-16-418-004-0000 20-16-418-004-0000 20-15-404-032-0000 20-15-404-032-0000 20-15-404-032-0000 20-15-411-018-0000 20-16-405-046-0000 20-16-405-046-0000 20-16-405-046-0000 20-16-140-02-0000 20-16-140-02-0000 20-16-114-021-0000 20-16-114-021-0000 20-16-114-021-0000 20-08-307-011-0000 20-08-307-011-0000 20-08-307-011-0000 20-08-307-011-0000 20-08-307-011-0000 20-08-307-011-0000 20-08-307-011-0000 20-08-307-011-0000 20-08-307-011-0000 20-08-307-011-0000 20-08-309-041-0000 20-08-309-041-0000 20-08-309-041-0000 20-08-309-041-0000 20-08-309-041-0000 20-08-309-041-0000 20-08-309-041-0000 20-08-309-041-0000 20-08-309-041-0000 20-08-309-041-0000 | 825 W 50TH PL 700 E 63RD ST 1403 E 65TH PL 6447 S KIMBARK AVE 6441 S COTTAGE GROVE AVE 6328 S GREENWOOD AVE 6328 S GREENWOOD AVE 6328 S GREENWOOD AVE 6315 S DREXEL AVE 8335 E 63RD ST 6300 S GREENWOOD AVE 1154 E 63RD ST 6300 S GREENWOOD AVE 6236 S KIMBARK AVE 6066 S STATE ST 6301 S STEWART AVE 5701 S INDIANA AVE 5624 S EMERALD AVE 5845 S HALSTED ST 6255 S STATE ST 325 W 61ST ST 6415 S PRINCETON AVE 5801 S INDIANA AVE 6041 S EBERHART AVE 6048 S ST LAWRENCE AVE 6049 S S LAWRENCE AVE 6049 S S LAWRENCE AVE 6049 S ST LAWRENCE AVE 6049 S S LAWRENCE AVE 6049 S ST LAWRENCE AVE 6049 S S LAWRENCE AVE 6049 S ST LAWRENCE AVE 6049 S ST LAWRENCE AVE | Owned by City | | RS-3 B3-3 RM-5 RS-2 B3-2 RT-4 PD 723 B1-3 B3-3 PD 723 PD 723 RM-5 RM-5 RM-5 RM-5 RM-5 RM-5 RM-5 RM-5 | 20 NEW CITY 20 WOODLAWN 20 WASHINGTON PARK 20 ENGLEWOOD 20 WASHINGTON PARK 20 ENGLEWOOD 20 ENGLEWOOD 20 ENGLEWOOD 20 WASHINGTON PARK 20 ENGLEWOOD 20 WOODLAWN 20 WOODLAWN 20 WOODLAWN 20 WOODLAWN 20 FORGLEWOOD 20 ENGLEWOOD 20 ENGL | Verified Verified Verified Unverified | 2/25/2000 - 10/28/1998 |
| 20-08-221-013-0000 20-15-422-027-0000 20-23-212-016-0000 20-23-102-008-0000 20-23-102-008-0000 20-23-104-003-0000 20-23-108-014-0000 20-23-104-003-0000 20-23-104-003-0000 20-23-106-038-0000 20-13-10-039-0000 20-14-117-009-0000 20-14-412-020-0000 20-16-415-004-0000 20-15-116-001-0000 20-15-116-001-0000 20-15-116-001-0000 20-15-12-025-0000 20-16-120-009-0000 20-15-312-025-0000 20-16-418-004-0000 20-15-120-031-0000 20-15-1404-032-0000 20-15-404-032-0000 20-15-404-032-0000 20-15-414-026-0000 20-15-414-026-0000 20-15-414-026-0000 20-16-418-004-0000 20-16-114-021-0000 20-16-114-021-0000 20-16-114-021-0000 20-16-114-021-0000 20-16-114-021-0000 20-16-114-021-0000 20-16-114-021-0000 20-16-114-021-0000 20-09-111-007-0000 20-08-307-011-0000 20-08-307-011-0000 20-08-307-011-0000 20-08-307-011-0000 20-08-307-011-0000 20-08-307-011-0000 20-08-307-011-0000 20-08-307-011-0000 20-08-307-011-0000 20-08-307-011-0000 20-08-307-011-0000 20-08-307-011-0000 20-08-309-011-0000 20-08-309-0010 20-08-309-0000 20-08-309-0000 20-08-309-0000 20-08-309-0000 20-08-309-0000 20-08-309-0000 20-08-309-0000 20-08-419-00000 20-08-419-000000 20-08-419-000000 20-08-419-00000000 | 825 W 50TH PL 700 E 63RD ST 1403 E 65TH PL 6447 S KIMBARK AVE 6441 S COTTAGE GROVE AVE 6328 S GREENWOOD AVE 6328 S GREENWOOD AVE 6328 S GREENWOOD AVE 6328 S GREENWOOD AVE 1531 S DREXEL AVE 835 E 63RD ST 6300 S GREENWOOD AVE 154 E 63RD ST 6239 S GREENWOOD AVE 154 E 63RD ST 6239 S GREENWOOD AVE 154 E 63RD ST 6239 S GREENWOOD AVE 6236 S KIMBARK AVE 6066 S STATE ST 6107 S STEWART AVE 5701 S INDIANA AVE 5624 S EMRAELD AVE 5845 S HALSTED ST 6255 S STATE ST 325 W 61ST ST 6145 S PRINCETON AVE 5801 S INDIANA AVE 6041 S EBERHART AVE 6048 S ST LAWRENCE AVE 6041 S EBERHART AVE 6041 S EBERHART AVE 6048 S ST LAWRENCE AVE 6045 S CHAMPLAIN AVE 6159 S RHODES AVE 5930 S LAFAVETTE AVE 349 W 60TH PL 326 W 58TH ST 6130 S EVANS AVE 5525 S HALSTED ST 5751 S UNION AVE 5003 S ASHLAND AVE 4047 S HALSTED ST 742 W 50TH PL 5121 S ELIZABETH ST 1224 W 52TH PL 5121 S ELIZABETH ST 1224 W 50TH PL 5121 S ELIZABETH ST 5123 S ELIZABETH ST 5123 S ELIZABETH ST 5124 S WABASH AVE 5538 S WABASH AVE 5546 S LAFLIN ST 5550 S LAFLIN ST 5531 S MORGAN ST 919 W 53RD ST | Owned by City | | RS-3 B3-3 RM-5 RS-2 B3-2 RT-4 PD 723 B1-3 RM-5 RM-5 RM-5 RM-5 RM-5 RM-5 RM-5 RM-5 | 20 NEW CITY 20 WOODLAWN 20 WASHINGTON PARK 20 ENGLEWOOD 20 WASHINGTON PARK 20 ENGLEWOOD 20 ENGLEWOOD 20 ENGLEWOOD 20 WASHINGTON PARK 20 ENGLEWOOD 20 WASHINGTON PARK 20 WOODLAWN 20 ENGLEWOOD 20 WOODLAWN 20 ENGLEWOOD 20 ENGLEWOOD 20 ENGLEWOOD 20 ENGLEWOOD 20 NEW CITY | Verified Verified Verified Unverified | 2/25/2000 - 10/28/1998 |
| 20-08-221-013-0000 20-15-422-027-0000 20-13-212-016-0000 20-23-102-008-0000 20-23-102-008-0000 20-23-104-004-0000 20-23-108-014-0000 20-23-104-038-0000 20-23-104-038-0000 20-23-106-038-0000 20-13-106-038-0000 20-14-117-009-0000 20-14-117-009-0000 20-16-415-004-0000 20-16-415-004-0000 20-16-110-009-0000 20-16-120-009-0000 20-16-120-009-0000 20-16-120-009-0000 20-16-120-009-0000 20-16-120-009-0000 20-16-120-009-0000 20-16-1418-004-0000 20-16-1418-004-0000 20-16-405-046-0000 20-16-405-046-0000 20-16-405-046-0000 20-16-409-004-0000 20-16-409-004-0000 20-16-114-021-0000 20-16-114-021-0000 20-16-114-021-0000 20-16-114-031-0000 20-16-114-031-0000 20-16-114-031-0000 20-16-114-031-0000 20-16-114-031-0000 20-16-114-031-0000 20-16-310-031-0000 20-16-310-031-0000 20-08-307-031-00000 20-08-307-031-00000 20-08-307-031-00000 20-08-307-031-00000 20-08-307-031-00000 20-08-307-031-00000 20-08-307-031-00000 20-08-307-031-00000 20-08-309-039-00000 20-08-309-039-00000 20-08-309-039-00000 20-08-309-039-00000 20-08-309-041-00000 20-08-128-014-00000 20-08-128-014-00000 20-08-128-014-00000 20-08-128-014-00000 20-08-128-014-00000 20-08-128-014-00000 20-08-128-014-00000 20-08-128-014-00000 | 825 W 50TH PL 700 E 63RD ST 1403 E 65TH PL 6447 S KIMBARK AVE 6441 S COTTAGE GROVE AVE 6328 S GREENWOOD AVE 6328 S GREENWOOD AVE 6328 S GREENWOOD AVE 6328 S GREENWOOD AVE 6315 S DREXEL AVE 8335 E 63RD ST 6300 S GREENWOOD AVE 1154 E 63RD ST 6300 S GREENWOOD AVE 1154 E 63RD ST 6239 S GREENWOOD AVE 6236 S KIMBARK AVE 6066 S STATE ST 6107 S STEWART AVE 5701 S INDIANA AVE 5624 S EMBRALD AVE 5845 S HALSTED ST 6255 S STATE ST 325 W 61ST ST 6145 S PRINCETON AVE 5801 S INDIANA AVE 6048 S ST LAWRENCE AVE 6048 S ST LAWRENCE AVE 6041 S EBERHART AVE 6048 S ST LAWRENCE AVE 6045 S CHAMPLAIN AVE 6159 S RHODES AVE 5930 S LAFAVETTE AVE 349 W 60TH PL 326 W 58TH ST 6130 S EVANS AVE 5525 S HALSTED ST 742 W 50TH PL 5121 S ELIZABETH ST 1204 W 52ND ST 5520 S WABASH AVE 5538 S LOOMIS BLVD | Owned by City | | RS-3 B3-3 RM-5 RS-2 B3-2 RT-4 PD 723 B1-3 PD 723 PD 723 RM-5 RM-5 RM-5 RM-5 RM-5 RM-5 RM-5 RM-5 | 20 NEW CITY 20 WOODLAWN 20 WASHINGTON PARK 20 ENGLEWOOD 20 WASHINGTON PARK 20 WOODLAWN 20 ENGLEWOOD 20 NEW CITY 2 | Verified Verified Verified Verified Unverified | 2/25/2000 - 10/28/1998 |
| 20-08-221-013-0000 20-15-422-027-0000 20-13-220-003-0000 20-23-102-008-0000 20-23-102-008-0000 20-23-106-043-0000 20-23-104-003-0000 20-23-104-003-0000 20-23-104-039-0000 20-23-106-038-0000 20-14-318-015-0000 20-14-318-015-0000 20-14-318-015-0000 20-14-317-009-0000 20-16-415-004-0000 20-15-116-001-0000 20-15-116-001-0000 20-15-116-001-0000 20-15-312-025-0000 20-16-120-009-0000 20-15-122-033-0000 20-15-404-0020 20-15-404-0000 20-15-404-0000 20-15-404-0000 20-15-404-0000 20-15-404-0000 20-15-404-0000 20-15-405-0000 20-15-405-0000 20-15-414-025-0000 20-15-1414-025-0000 20-15-1414-025-0000 20-15-1414-025-0000 20-15-1415-00000 20-15-1416-00000 20-15-1416-00000 20-15-1416-00000 20-15-1416-00000 20-15-140-00000 20-15-100-0018-00000 20-15-100-0018-00000 20-15-100-0018-00000 20-08-307-011-00000 20-08-307-011-00000 20-08-307-011-00000 20-08-307-038-0000 20-08-309-0010-0000 20-08-309-0010-00000 20-08-309-0010-00000 20-08-309-0010-00000 20-08-309-00000 20-08-309-0000 20-08-309-00000 20-08-419-00000 20-08-419-00000 20-08-419-00000 20-08-419-00000 20-08-128-016-00000 20-08-128-016-00000 20-08-128-016-00000 20-08-128-016-00000 20-08-128-016-00000 20-08-128-016-00000 20-08-128-016-00000 20-08-128-016-00000 20-08-128-016-00000 20-08-128-016-00000 20-08-128-016-00000 20-08-128-016-00000 20-08-128-016-00000 | 825 W 50TH PL 700 E 63RD ST 1403 E 65TH PL 6447 S KIMBARK AVE 6441 S COTTAGE GROVE AVE 6328 S GREENWOOD AVE 6328 S GREENWOOD AVE 6328 S GREENWOOD AVE 6328 S GREENWOOD AVE 6315 S DREXEL AVE 8335 E 63RD ST 6300 S GREENWOOD AVE 1154 E 63RD ST 6300 S GREENWOOD AVE 6236 S GREENWOOD AVE 6236 S KIMBARK AVE 6066 S STATE ST 6107 S STEWART AVE 5701 S INDIANA AVE 5624 S EMERALD AVE 5845 S HALSTED ST 6255 S STATE ST 325 W 61ST ST 6145 S PRINCETON AVE 5801 S INDIANA AVE 6048 S ST LAWRENCE AVE 6041 S EBERHART AVE 6048 S ST LAWRENCE AVE 6045 S CHAMPLAIN AVE 5390 S LAFAYETTE AVE 349 W 60TH PL 326 W 58TH ST 6130 S EVANS AVE 5525 S HALSTED ST 5751 S UNION AVE 5003 S ASHLAND AVE 4947 S HALSTED ST 1224 W 50TH PL 5121 S ELIZABETH ST 5123 S ELIZABETH ST 5123 S ELIZABETH ST 5123 S ELIZABETH ST 5123 S LIZABETH ST 5123 S ELIZABETH ST 5123 S LAFANS AVE 5528 S WABASH AVE 5528 S WABASH AVE 5528 S LAFLIN ST 5311 S MORGAN ST 919 W 53RD ST 5039 S LOOMIS BLVD 5030 S LAFASTED ST | Owned by City | | RS-3 B3-3 RM-5 RS-2 B3-2 RT-4 PD 723 B1-3 B1-3 B1-3 PD 723 RM-5 C1-2 RS-3 RM-5 C1-2 C1-2 RS-3 RM-5 B2-1 RM-5 RM-5 B2-1 RM-5 RM-5 B2-1 RM-5 B3-3 RM-5 B2-1 RM-5 RS-3 RM-5 B2-1 RM-5 RS-3 RM-5 B3-2 C1-2 RS-3 RM-5 RS-3 RS-3 RS-3 RS-3 RT-4 RT-4 RT-4 RT-4 RT-4 RT-4 RT-4 RT-4 | 20 NEW CITY 20 WOODLAWN 20 WASHINGTON PARK 20 ENGLEWOOD 20 WASHINGTON PARK 20 ENGLEWOOD 20 ENGLEWOOD 20 ENGLEWOOD 20 ENGLEWOOD 20 WASHINGTON PARK 20 ENGLEWOOD 20 WOODLAWN 20 WOODLAWN 20 WOODLAWN 20 WOODLAWN 20 WOODLAWN 20 WOODLAWN 20 ENGLEWOOD 20 ENGLEWO | Verified Verified Verified Unverified | 2/25/2000 - 10/28/1998 |
| 20-08-221-013-0000 20-15-422-027-0000 20-13-212-016-0000 20-23-102-008-0000 20-23-102-008-0000 20-23-104-004-0000 20-23-108-014-0000 20-23-104-038-0000 20-23-104-038-0000 20-23-106-038-0000 20-13-106-038-0000 20-14-117-009-0000 20-14-117-009-0000 20-16-415-004-0000 20-16-415-004-0000 20-16-110-009-0000 20-16-120-009-0000 20-16-120-009-0000 20-16-120-009-0000 20-16-120-009-0000 20-16-120-009-0000 20-16-120-009-0000 20-16-1418-004-0000 20-16-1418-004-0000 20-16-405-046-0000 20-16-405-046-0000 20-16-405-046-0000 20-16-409-004-0000 20-16-409-004-0000 20-16-114-021-0000 20-16-114-021-0000 20-16-114-021-0000 20-16-114-031-0000 20-16-114-031-0000 20-16-114-031-0000 20-16-114-031-0000 20-16-114-031-0000 20-16-114-031-0000 20-16-310-031-0000 20-16-310-031-0000 20-08-307-031-00000 20-08-307-031-00000 20-08-307-031-00000 20-08-307-031-00000 20-08-307-031-00000 20-08-307-031-00000 20-08-307-031-00000 20-08-307-031-00000 20-08-309-039-00000 20-08-309-039-00000 20-08-309-039-00000 20-08-309-039-00000 20-08-309-041-00000 20-08-128-014-00000 20-08-128-014-00000 20-08-128-014-00000 20-08-128-014-00000 20-08-128-014-00000 20-08-128-014-00000 20-08-128-014-00000 20-08-128-014-00000 | 825 W 50TH PL 700 E 63RD ST 1403 E 65TH PL 6447 S KIMBARK AVE 6441 S COTTAGE GROVE AVE 6328 S GREENWOOD AVE 6328 S GREENWOOD AVE 6328 S GREENWOOD AVE 6328 S GREENWOOD AVE 6315 S DREXEL AVE 8335 E 63RD ST 6300 S GREENWOOD AVE 1154 E 63RD ST 6300 S GREENWOOD AVE 1154 E 63RD ST 6239 S GREENWOOD AVE 6236 S KIMBARK AVE 6066 S STATE ST 6107 S STEWART AVE 5701 S INDIANA AVE 5624 S EMBRALD AVE 5845 S HALSTED ST 6255 S STATE ST 325 W 61ST ST 6145 S PRINCETON AVE 5801 S INDIANA AVE 6048 S ST LAWRENCE AVE 6048 S ST LAWRENCE AVE 6041 S EBERHART AVE 6048 S ST LAWRENCE AVE 6045 S CHAMPLAIN AVE 6159 S RHODES AVE 5930 S LAFAVETTE AVE 349 W 60TH PL 326 W 58TH ST 6130 S EVANS AVE 5525 S HALSTED ST 742 W 50TH PL 5121 S ELIZABETH ST 1204 W 52ND ST 5520 S WABASH AVE 5538 S LOOMIS BLVD | Owned by City | | RS-3 B3-3 RM-5 RS-2 B3-2 RT-4 PD 723 B1-3 PD 723 PD 723 RM-5 RM-5 RM-5 RM-5 RM-5 RM-5 RM-5 RM-5 | 20 NEW CITY 20 WOODLAWN 20 WASHINGTON PARK 20 ENGLEWOOD 20 WASHINGTON PARK 20 WOODLAWN 20 ENGLEWOOD 20 NEW CITY 2 | Verified Verified Verified Verified Unverified | 2/25/2000 - 10/28/1998 |

| 20-08-428-043-0000 20-15-107-018-0000 20-08-401-025-0000 | | | | | | | |
|---------------------------------------------------------------------------------------------------------------------------------------------------------------------------------------------------------------------------------------------------------------------------------------------------------------------------------------------------------------------------------------------------------------------------------------------------------------------------------------------------------------------------------------------------------------------------------------------------------------------------------------------------------------------------------------------------------------------------------------------------------------------------------------------------------------------------------------------------------------------------------------------------------------------------------------------------------------------------------------------------------------------------------------------------------------------------------------------------------------------------------------------------------------------------------------------------------------------------------------------------------------------------------------------------------------------------|------------------------------------------------------------------------------------------------------------------------------------------------------------------------------------------------------------------------------------------------------------------------------------------------------------------------------------------------------------------------------------------------------------------------------------------------------------------------------------------------------------------------------------------------------------------------------------------------------------------------------------------------------------------------------------------------------------------------------------------------------------------------------------------------------------------------------------------------------------------------------------------------------------------------------------------------------------------------------------------------------------------------------------------------------------------|-------------------------------------------------------------------------------------------------------------------------------------------------------------------------------------------------------------------------------------------------------------------------------------------------------------------------------------------------------------------------------------------------------------------------------------------------------------------------------------------------------------------------------------------------------------------------------------------------------------------------------------------------------------------------------------------------------------------------------------------------------------------------------------------------------------------------------------------------------------------------------------------------------------------------------------------------------------------------------------------------------------------------------------------------------------------------------------------------------------------------------------------------------------------------------|----------------------------|----------------------------------------------------------------------------------------------------------------------------------------------------------------------|--------------------------------------------------------------------------------------------------------------------------------------------------------------------------------------------------------------------------------------------------------------------------------------------------------------------------------------------------------------------------------------------------------------------------------------------------------------------------------------------------------------------------------------------------------------------------------------------------------------------------------------------------------------------------------------------------------------------------------------------------------------------------------------------------------------------------------------------------------------------------------------------------------------------------------------------------------------------------------------------------------------------------------------------------------------------------------------------------------------------------------------------------------------------------------------------------------------------------------------------------------------------------------------------------------------------------------------------------------------------------------------------------------------------------------------------------------------------------------------------------------------------------------------------------------------------------------------------------------------------------------------------------------------------------------------------------------------------------------------------------------------------------------------------------------------------------------------------------------------------------------------------------------------------------------------------------------------------------------------------------------------------------------------------------------------------------------------------------------------------------------|--------------------------------------------------------------------------------------------------------------------------------------------------------------------------------------------------------------------------------------------------------------------------------------------------------------------------------------------------------------------------------------------------------------------------------------------------------------------------------------------------------------------------------------------------------------------------------------------------------------------------------------------------------------------------------------------------------------------------------------------------------------------------------------------------------------------------------------------------------------------------------------------------------------------------------------------------------------------------------------------------------------------------------------------------------------------------------------------------------------------------------------------------------------------------------------------------------------------------------------------------------------------------------------------------------------------------------------------------------------------------------------------------------------------------------------------------------------------------------------------------------------------------------------------------------------------------------------------------------------------------------------------------------------------------------------------------------------------------------------------------------------------------------------------------------------------------------------------------------------------------------------------------------------------------------------------------------------------------------------------------------------------------------------------------------------------------------------------------------------------------------------------------------------------------------------------------------------------------------------------------------------------------------------------------------------------------------------------------------------------------------------------------------------------------------------------------------------------------------|-------------------------------------------------------------------------|
| | 5410 S HALSTED ST | Owned by City | - | B3-2 | 20 NEW CITY | Unverified | - |
| | 5602 S WABASH AVE | Owned by City | - | RT-4 | 20 WASHINGTON PARK | Unverified | - |
| | 5100 S ABERDEEN ST | Owned by City | - | B3-2 | 20 NEW CITY | Unverified | - |
| 20-08-216-001-0000 20-08-402-019-0000 | 5001 S ABERDEEN ST 5149 S ABERDEEN ST | Owned by City | - | RS-3 RS-3 | 20 NEW CITY 20 NEW CITY | Unverified Unverified | - |
| | | Owned by City | - | RS-3 | | | - |
| 20-08-402-038-0000 20-08-404-015-0000 | 5140 S CARPENTER ST 923 W 51ST ST | Owned by City Owned by City | - | RT-4 | 20 NEW CITY 20 NEW CITY | Unverified Unverified | - |
| 20-08-304-018-0000 | 5145 S LOOMIS BLVD | Owned by City | _ | RT-4 | 20 NEW CITY | Unverified | _ |
| 20-08-409-008-0000 | 5219 S MAY ST | Owned by City | | RS-3 | 20 NEW CITY | Unverified | _ |
| 20-09-316-029-0000 | 5320 S EMERALD AVE | Owned by City | - | RS-3 | 20 NEW CITY | Unverified | - |
| 20-09-317-028-0000 | 5312 S UNION AVE | Owned by City | - | RS-3 | 20 NEW CITY | Unverified | - |
| 20-09-324-007-0000 | 749 W 54TH ST | Owned by City | - | B1-2 | 20 NEW CITY | Unverified | - |
| 20-15-304-020-0000 | 314 E 60TH ST | Owned by City | - | RM-5 | 20 WASHINGTON PARK | Unverified | - |
| 20-09-300-013-0000 | 5133 S HALSTED ST | Owned by City | - | C1-2 | 20 NEW CITY | Unverified | - |
| 20-09-300-017-0000 | 5145 S HALSTED ST | Owned by City | - | C1-2 | 20 NEW CITY | Unverified | - |
| 20-22-207-011-0000 | 6331 S EVANS AVE | Owned by City | - | RT-4 | 20 WOODLAWN | Unverified | - |
| 20-21-204-032-0000 | 6212 S STEWART AVE | Owned by City | - | RS-3 | 20 ENGLEWOOD | Unverified | - |
| 20-22-214-015-0000 | 6447 S LANGLEY AVE | Owned by City | - | RT-4 | 20 WOODLAWN | Unverified | - |
| 20-22-215-025-0000 | 6440 S COTTAGE GROVE AVE | Owned by City | - | B3-3 RT-4 | 20 WOODLAWN | Unverified | - |
| 20-22-226-021-0000 20-21-113-032-0000 | 6614 S RHODES AVE 6442 S EGGLESTON AVE | Owned by City Owned by City | - | RT-4 | 20 WOODLAWN 20 ENGLEWOOD | Unverified Unverified | - |
| 20-21-113-032-0000 | 6433 S NORMAL BLVD | Owned by City | - | RT-4 | 20 ENGLEWOOD 20 ENGLEWOOD | Unverified | |
| 20-16-115-027-0000 | 5746 S WALLACE ST | Owned by City | _ | M1-2 | 20 ENGLEWOOD | Unverified | _ |
| 20-14-316-030-0000 | 6206 S GREENWOOD AVE | Owned by City | - | RM-5 | 20 WOODLAWN | Unverified | - |
| 20-16-420-004-0000 | 6213 S PRINCETON AVE | Owned by City | - | RS-3 | 20 ENGLEWOOD | Verified | 8/18/2010 - |
| 20-16-300-058-0000 | 701 W 59TH ST | Owned by City | - | RS-3 | 20 ENGLEWOOD | Unverified | - |
| 20-16-302-036-0000 | 5919 S LOWE AVE | Owned by City | - | M1-2 | 20 ENGLEWOOD | Unverified | - |
| 20-16-303-022-0000 | 555 W 59TH ST | Owned by City | - | M1-2 | 20 ENGLEWOOD | Unverified | - |
| 20-16-313-004-0000 | 547 W 60TH PL | Owned by City | - | RS-3 | 20 ENGLEWOOD | Unverified | - |
| 20-16-314-005-0000 | 443 W 60TH PL | Owned by City | - | RS-3 | 20 ENGLEWOOD | Verified | 2/18/1997 - |
| 20-16-302-025-0000 | 612 W 60TH ST | Owned by City | - | RS-3 | 20 ENGLEWOOD | Unverified | - |
| 20-16-304-022-0000 | 512 W 60TH ST | Owned by City | - | RS-3 | 20 ENGLEWOOD | Unverified | - |
| 20-16-302-013-0000 | 5936 S WALLACE ST | Owned by City | - | M1-2 | 20 ENGLEWOOD | Unverified | |
| 20-15-120-005-0000 | 5819 S WABASH AVE | Owned by City | - | RT-4 | 20 WASHINGTON PARK | Verified | 9/28/2012 - |
| 20-21-113-013-0000 | 6441 S NORMAL BLVD 6552 S HALSTED ST | Owned by City | - | RT-4 | 20 ENGLEWOOD | Verified Unverified | 9/13/2012 - |
| 20-20-223-032-0000 20-21-122-007-0000 | 431 W 65TH PL | Owned by City Owned by City | - | B3-2 RT-4 | 20 ENGLEWOOD 20 ENGLEWOOD | Unverified | - |
| 20-21-122-007-0000 | 524 W 65TH PL | Owned by City | | RT-4 | 20 ENGLEWOOD 20 ENGLEWOOD | Unverified | |
| 20-21-119-026-0000 | 512 W 65TH PL | Owned by City | _ | RT-4 | 20 ENGLEWOOD | Unverified | |
| 20-21-121-005-0000 | 427 W 65TH ST | Owned by City | _ | RT-4 | 20 ENGLEWOOD | Unverified | _ |
| 20-21-114-017-0000 | 6449 S EGGLESTON AVE | Owned by City | - | RT-4 | 20 ENGLEWOOD | Unverified | - |
| 20-21-105-031-0000 | 6330 S NORMAL BLVD | Owned by City | - | RT-4 | 20 ENGLEWOOD | Unverified | - |
| 20-16-322-011-0000 | 517 W 62ND ST | Owned by City | - | RS-3 | 20 ENGLEWOOD | Unverified | - |
| 20-16-317-029-0000 | 6102 S STEWART AVE | Owned by City | - | RS-3 | 20 ENGLEWOOD | Unverified | - |
| 20-07-230-038-0000 | 5048 S ASHLAND AVE | Owned by City | - | B3-2 | 20 NEW CITY | Unverified | - |
| 20-21-204-028-0000 | 6204 S STEWART AVE | Owned by City | - | RS-3 | 20 ENGLEWOOD | Partially Verified | 3/24/1982 - |
| 20-08-128-003-0000 | 5005 S LOOMIS BLVD | Owned by City | - | RS-3 | 20 NEW CITY | Verified | 11/26/1996 - |
| 20-23-104-032-0000 | 6451 S DREXEL AVE | Owned by City | - | RT-4 | 20 WOODLAWN | Verified | 9/22/1980 - |
| 20-21-206-013-0000 | 220 W 65TH ST | Owned by City | - | RM-5 | 20 ENGLEWOOD | Verified | 5/21/1975 - |
| 20-23-110-018-0000 | 6427 S UNIVERSITY AVE | Owned by City | - | RT-4 | 20 WOODLAWN | Verified | 5/26/1977 - |
| 20-23-212-024-0000 | 6543 S KIMBARK AVE | Owned by City | - | RS-2 | 20 WOODLAWN | Partially Verified | - |
| 20-23-104-017-0000 20-23-101-012-0000 | 6359 S DREXEL AVE | Owned by City Owned by City | - | RT-4 RM-5 | 20 WOODLAWN 20 WOODLAWN | Partially Verified | - |
| | 851 E 63RD PL | | - | RS-3 | | Partially Verified | - |
| 20-16-302-029-0000 20-16-311-009-0000 | 608 W 60TH ST 515 W 60TH ST | Owned by City Owned by City | - | RS-3 | 20 ENGLEWOOD 20 ENGLEWOOD | Partially Verified Partially Verified | |
| 20-23-204-004-0000 | 6450 S BLACKSTONE AVE | Owned by City | - | PD 894 | 20 WOODLAWN | Verified | 10/22/1979 - |
| 20-23-204-002-0000 | 6400 S BLACKSTONE AVE | Owned by City | _ | PD 894 | 20 WOODLAWN | Verified | 10/22/1979 - |
| 20-14-317-025-0000 | 1122 E 63RD ST | Owned by City | - | PD 723 | 20 WOODLAWN | Partially Verified | |
| 20-14-315-021-0000 | 6230 S ELLIS AVE | Owned by City | - | PD 1182 | 20 WOODLAWN | Partially Verified | - |
| 20-22-405-024-0000 | 6710 S EVANS AVE | Owned by City | - | RS-3 | 20 WOODLAWN | Unverified | |
| | | | | | | | - |
| 20-21-120-008-0000 | 6549 S PARNELL AVE | Owned by City | - | RT-4 | 20 ENGLEWOOD | Partially Verified | |
| 20-21-120-008-0000 20-21-122-019-0000 | 6549 S PARNELL AVE 6558 S STEWART AVE | Owned by City Owned by City | - | RT-4 RT-4 | 20 ENGLEWOOD | | |
| 20-21-120-008-0000 20-21-122-019-0000 20-16-414-039-0000 | 6558 S STEWART AVE 6066 S STATE ST | Owned by City Owned by City | - | RT-4 C1-2 | 20 ENGLEWOOD 20 WASHINGTON PARK | Partially Verified Partially Verified Verified | - - - - 3/2/1981 - |
| 20-21-120-008-0000 20-21-122-019-0000 20-16-414-039-0000 20-21-114-041-0000 | 6558 S STEWART AVE 6066 S STATE ST 420 W 65TH ST | Owned by City Owned by City Owned by City | - | RT-4 C1-2 RT-4 | 20 ENGLEWOOD 20 WASHINGTON PARK 20 ENGLEWOOD | Partially Verified Partially Verified Verified Partially Verified | |
| 20-21-120-008-0000 20-21-122-019-0000 20-16-414-039-0000 20-21-114-041-0000 20-21-113-002-0000 | 6558 S STEWART AVE 6066 S STATE ST 420 W 65TH ST 6359 S NORMAL BLVD | Owned by City Owned by City Owned by City Owned by City | - | RT-4 C1-2 RT-4 RT-4 | 20 ENGLEWOOD 20 WASHINGTON PARK 20 ENGLEWOOD 20 ENGLEWOOD | Partially Verified Partially Verified Verified Partially Verified Partially Verified | 3/2/1981 - |
| 20-21-120-008-0000 20-21-122-019-0000 20-16-414-039-0000 20-21-114-041-0000 20-21-113-002-0000 20-22-220-027-0000 | 6558 S STEWART AVE 6066 S STATE ST 420 W 65TH ST 6359 S NORMAL BLVD 6520 S CHAMPLAIN AVE | Owned by City Owned by City Owned by City Owned by City Owned by City | - - - - | RT-4 C1-2 RT-4 RT-4 RT-4 | 20 ENGLEWOOD 20 WASHINGTON PARK 20 ENGLEWOOD 20 ENGLEWOOD 20 WOODLAWN | Partially Verified Partially Verified Verified Partially Verified Partially Verified Unverified | 3/2/1981 |
| 20-21-120-008-0000 20-21-122-019-0000 20-16-414-039-0000 20-21-114-041-0000 20-21-113-002-0000 20-22-20-027-0000 20-15-401-011-0000 | 6558 S STEWART AVE 6066 S STATE ST 420 W 65TH ST 6359 S NORMAL BLVD 6520 S CHAMPLAIN AVE 6035 S DR MARTIN LUTHER KING JR DR | Owned by City Owned by City Owned by City Owned by City Owned by City Owned by City | - - - - - | RT-4 C1-2 RT-4 RT-4 RT-4 RM-5 | 20 ENGLEWOOD 20 WASHINGTON PARK 20 ENGLEWOOD 20 ENGLEWOOD 20 WOODLAWN 20 WOODLAWN | Partially Verified Partially Verified Verified Partially Verified Partially Verified Unverified Unverified | |
| 20-21-120-008-0000 20-21-122-019-0000 20-16-414-039-0000 20-21-114-041-0000 20-21-113-002-0000 20-22-220-027-0000 20-15-401-011-0000 20-16-317-030-0000 | 6558 S STEWART AVE 6066 S STATE ST 420 W 6571h ST 6359 S NORMAL BLVD 6520 S CHAMPLAIN AVE 6035 S DR MARTIN LUTHER KING JR DR 6104 S STEWART AVE | Owned by City Owned by City Owned by City Owned by City Owned by City Owned by City Owned by City | | RT-4 C1-2 RT-4 RT-4 RT-4 RM-5 RS-3 | 20 ENGLEWOOD 20 WASHINGTON PARK 20 ENGLEWOOD 20 ENGLEWOOD 20 WOODLAWN 20 WOODLAWN 20 ENGLEWOOD | Partially Verified Partially Verified Verified Partially Verified Partially Verified Unverified Unverified Partially Verified | - · · · · · · · · · · · · · · · · · · · |
| 20-21-120-008-0000 20-21-122-019-0000 20-21-124-019-0000 20-21-114-041-0000 20-21-139-002-0000 20-15-401-011-0000 20-16-317-030-0000 20-16-317-030-0000 | 6558 S STEWART AVE 6066 S STATE ST 420 W 65TH ST 6339 S NORMAL BLVD 6520 S CHAMPLAIN AVE 6035 S DR MARTIN LUTHER KING JR DR 6104 S STEWART AVE 6158 S INGLESIDE AVE | Owned by City | | RT-4 C1-2 RT-4 RT-4 RT-4 RM-5 RS-3 RM-5 | 20 ENGLEWOOD 20 WASHINGTON PARK 20 ENGLEWOOD 20 ENGLEWOOD 20 WOODLAWN 20 WOODLAWN 20 ENGLEWOOD 20 ENGLEWOOD 20 WOODLAWN | Partially Verified Partially Verified Verified Partially Verified Partially Verified Unverified Unverified Partially Verified Verified | |
| 20-21-120-008-0000 20-21-122-019-0000 20-16-414-039-0000 20-21-114-041-0000 20-21-113-002-0000 20-22-220-027-0000 20-15-401-011-0000 20-16-317-030-0000 | 6558 S STEWART AVE 6066 S STATE ST 420 W 6571h ST 6359 S NORMAL BLVD 6520 S CHAMPLAIN AVE 6035 S DR MARTIN LUTHER KING JR DR 6104 S STEWART AVE | Owned by City Owned by City Owned by City Owned by City Owned by City Owned by City Owned by City | | RT-4 C1-2 RT-4 RT-4 RT-4 RM-5 RS-3 | 20 ENGLEWOOD 20 WASHINGTON PARK 20 ENGLEWOOD 20 ENGLEWOOD 20 WOODLAWN 20 WOODLAWN 20 ENGLEWOOD | Partially Verified Partially Verified Verified Partially Verified Partially Verified Unverified Unverified Partially Verified | - · · · · · · · · · · · · · · · · · · · |
| 20-21-120-008-0000 20-21-122-019-0000 20-12-122-019-0000 20-13-140-0000 20-21-113-002-0000 20-12-20-027-0000 20-15-401-011-0000 20-16-317-030-0000 20-16-317-030-0000 20-08-417-032-0000 | 6558 S STEWART AVE 6066 S STATE ST 420 W 65TH ST 6359 S NORMAL BLVD 6520 S CHAMPLAIN AVE 6035 S DR MARTIN LUTHER KING JR DR 6104 S STEWART AVE 6165 S STEWART AVE 6158 S INGLESIDE AVE 5322 S CARPENTER ST | Owned by City | - | RT-4 C1-2 RT-4 RT-4 RT-4 RM-5 RS-3 RM-5 RS-3 | 20 ENGLEWOOD 20 WASHINGTON PARK 20 ENGLEWOOD 20 ENGLEWOOD 20 WOODLAWN 20 WOODLAWN 20 ENGLEWOOD 20 WOODLAWN 20 ENGLEWOOD 20 WOODLAWN 20 NEW CITY | Partially Verified Partially Verified Verified Partially Verified Partially Verified Unverified Partially Verified Verified Verified | |
| 20-21-120-008-0000 20-21-122-019-0000 20-21-124-019-0000 20-21-114-041-0000 20-21-113-002-0000 20-12-20-027-0000 20-15-401-011-0000 20-16-317-030-0000 20-14-308-037-0000 20-08-411-032-0000 20-08-411-016-0000 | 6558 S STEWART AVE 6066 S STATE ST 420 W 6571 ST 6359 S NORMAL BLVD 6520 S CHAMPLAIN AVE 6035 S DR MARTIN LUTHER KING JR DR 6104 S STEWART AVE 6158 S INGLESIDE AVE 5232 S CARPENTER ST 5231 S CARPENTER ST | Owned by City Owned by City | - - - | RT-4 C1-2 RT-4 RT-4 RT-4 RM-5 RS-3 RM-5 RS-3 RS-3 | 20 ENGLEWOOD 20 WASHINGTON PARK 20 ENGLEWOOD 20 ENGLEWOOD 20 WOODLAWN 20 WOODLAWN 20 ENGLEWOOD 20 WOODLAWN 20 ENGLEWOOD 20 WOODLAWN 20 NEW CITY 20 NEW CITY | Partially Verified Partially Verified Verified Partially Verified Partially Verified Unverified Unverified Partially Verified Verified Verified Verified | |
| 20-21-120-008-0000 20-21-122-019-0000 20-21-124-039-0000 20-21-114-041-0000 20-21-13-002-0000 20-15-401-011-0000 20-16-317-030-0000 20-16-308-037-0000 20-08-417-032-0000 20-08-411-016-0000 20-22-22-6018-0000 | 6558 S STEWART AVE 6066 S STATE ST 420 W 65TH ST 6359 S NORMAL BLVD 6520 S CHAMPLAIN AVE 6035 S DR MARTIN LUTHER KING JR DR 6104 S STEWART AVE 6158 S INGLESIDE AVE 5322 S CARPENTER ST 5221 S CARPENTER ST 6608 S RHODES AVE | Owned by City Owned by City | - - - | RT-4 C1-2 RT-4 RT-4 RT-4 RM-5 RS-3 RM-5 RS-3 RS-3 RT-4 | 20 ENGLEWOOD 20 WASHINGTON PARK 20 ENGLEWOOD 20 ENGLEWOOD 20 WOODLAWN 20 WOODLAWN 20 ENGLEWOOD 20 WOODLAWN 20 NEW CITY 20 NEW CITY 20 WOODLAWN | Partially Verified Partially Verified Verified Partially Verified Partially Verified Unverified Unverified Verified Verified Verified Verified Verified Unverified Unverified Unverified | 9/20/1976 - 5/28/2004 - 6/16/2004 - 3/31/1978 - |
| 20-21-120-008-0000 20-21-122-019-0000 20-21-124-039-0000 20-21-114-041-0000 20-21-113-002-0000 20-15-401-011-0000 20-16-317-030-0000 20-16-317-030-0000 20-08-417-032-0000 20-08-411-016-0000 20-22-226-018-0000 20-08-319-021-0000 20-23-220-011-0000 20-23-106-029-0000 | 6558 S STEWART AVE 6066 S STATE ST 420 W 65TH ST 6359 S NORMAL BLVD 6520 S CHAMPLAIN AVE 6035 S DR MARTIN LUTHER KING JR DR 6104 S STEWART AVE 6158 S INGLESIDE AVE 5322 S CARPENTER ST 5231 S CARPENTER ST 6608 S RHODES AVE 5408 S LOOMIS BLVD 1433 E 65TH PL 6431 S ELLIS AVE | Owned by City | - - - | RT-4 C1-2 RT-4 RT-4 RT-4 RM-5 RS-3 RM-5 RS-3 RS-3 RT-4 RT-4 RM-5 RT-4 | 20 ENGLEWOOD 20 WASHINGTON PARK 20 ENGLEWOOD 20 ENGLEWOOD 20 WOODLAWN 20 WOODLAWN 20 ENGLEWOOD 20 WOODLAWN 20 NEW CITY 20 NEW CITY 20 WOODLAWN 20 WOODLAWN 20 WOODLAWN | Partially Verified Partially Verified Verified Partially Verified Partially Verified Unverified Partially Verified Verified Verified Verified Verified Verified Verified Verified Verified Unverified Unverified Unverified Unverified | 9/20/1976 - 5/28/2004 - 6/16/2004 - 3/31/1978 - |
| 20-21-120-008-0000 20-21-122-019-0000 20-21-122-019-0000 20-21-114-041-0000 20-21-113-002-0000 20-22-220-027-0000 20-15-401-011-0000 20-16-317-030-0000 20-18-308-037-0000 20-08-417-032-0000 20-08-411-016-0000 20-28-226-018-0000 20-28-226-018-0000 20-28-319-021-0000 20-28-319-021-0000 20-28-319-031-0000 20-28-310-0000000 20-28-310-3007-0000 | 6558 S STEWART AVE 6066 S STATE ST 420 W 65TH ST 6359 S NORMAL BLVD 6520 S CHAMPLAIN AVE 6035 S DR MARTIN LUTHER KING JR DR 6104 S STEWART AVE 6158 S INGLESIDE AVE 5322 S CARPENTER ST 5231 S CARPENTER ST 5231 S CARPENTER ST 6608 S RHODES AVE 5408 S LOOMIS BLVD 1433 E 65TH PL 6431 S ELILS AVE 6419 S MARYLAND AVE | Owned by City | - - - - - - | RT-4 C1-2 RT-4 RT-4 RM-5 RS-3 RM-5 RS-3 RS-3 RT-4 RT-4 RM-5 RT-4 | 20 ENGLEWOOD 20 WASHINGTON PARK 20 ENGLEWOOD 20 ENGLEWOOD 20 WOODLAWN 20 ENGLEWOOD 20 WOODLAWN 20 ENGLEWOOD 20 WOODLAWN 20 NEW CITY 20 WOODLAWN 20 WOODLAWN 20 WOODLAWN | Partially Verified Partially Verified Verified Partially Verified Partially Verified Unverified Partially Verified Verified Verified Verified Verified Verified Unverified Unverified Unverified Unverified Unverified Unverified Unverified Unverified | 9/20/1976 - 5/28/2004 - 6/16/2004 - 3/31/1978 - |
| 20-21-120-008-0000 20-21-122-019-0000 20-12-122-019-0000 20-12-114-041-0000 20-21-113-002-0000 20-12-113-002-0000 20-15-401-011-0000 20-16-317-030-0000 20-14-308-037-0000 20-08-411-016-0000 20-22-226-018-0000 20-08-319-021-0000 20-23-106-029-0000 20-23-106-029-0000 20-23-109-002-0000 | 6558 S STEWART AVE 6066 S STATE ST 420 W 6571 ST 6359 S NORMAL BLVD 6520 S CHAMPLAIN AVE 6035 S DR MARTIN LUTHER KING JR DR 6104 S STEWART AVE 6158 S INGLESIDE AVE 5232 S CARPENTER ST 5231 S CARPENTER ST 6608 S RHODES AVE 5408 S LOOMIS BLVD 1433 E 65TH PL 6431 S ELLIS AVE 6439 S RHAVLAND AVE 6349 S GREENWOOD AVE | Owned by City | - - - | RT-4 C1-2 RT-4 RT-4 RM-5 RS-3 RM-5 RS-3 RS-3 RT-4 RT-4 RM-5 RT-4 RT-4 RT-4 RT-4 RT-4 RT-4 | 20 ENGLEWOOD 20 WASHINGTON PARK 20 ENGLEWOOD 20 ENGLEWOOD 20 WOODLAWN 20 WOODLAWN 20 ENGLEWOOD 20 WOODLAWN 20 NEW CITY 20 NEW CITY 20 NEW CITY 20 WOODLAWN 20 NEW CITY 20 WOODLAWN | Partially Verified Partially Verified Verified Partially Verified Partially Verified Unverified Partially Verified Verified Verified Verified Verified Unverified Unverified Unverified Unverified Unverified Unverified Unverified Unverified Unverified Unverified Unverified Unverified Unverified Unverified Unverified Unverified Unverified Unverified Unverified | 9/20/1976 - 5/28/2004 - 6/16/2004 - 3/31/1978 - |
| 20-21-120-008-0000 20-21-122-019-0000 20-21-124-039-0000 20-21-114-041-0000 20-21-113-002-0000 20-15-401-011-0000 20-16-317-030-0000 20-16-317-030-0000 20-08-417-032-0000 20-08-411-016-0000 20-28-226-018-0000 20-08-319-021-0000 20-23-106-029-0000 20-23-106-029-0000 20-23-108-007-0000 20-23-108-007-0000 20-23-114-038-0000 | 6558 S STEWART AVE 6066 S STATE ST 420 W 65TH ST 6339 S NORMAL BLVD 6520 S CHAMPLAIN AVE 6035 S DR MARTIN LUTHER KING JR DR 6104 S STEWART AVE 6158 S INGLESIDE AVE 5322 S CARPENTER ST 5221 S CARPENTER ST 5221 S CARPENTER ST 5408 S RHODES AVE 5408 S LOOMIS BLVD 1433 E 65TH PL 6431 S ELLIS AVE 6419 S MARYLAND AVE 6349 S GREENWOOD AVE 6556 S INGLESIDE AVE | Owned by City | - - - - - - | RT-4 C1-2 RT-4 RT-4 RT-4 RM-5 RS-3 RM-5 RS-3 RS-3 RT-4 RT-4 RM-5 RT-4 RT-4 RT-4 RT-4 RT-4 | 20 ENGLEWOOD 20 WASHINGTON PARK 20 ENGLEWOOD 20 ENGLEWOOD 20 WOODLAWN 20 WOODLAWN 20 ENGLEWOOD 20 WOODLAWN 20 NEW CITY 20 WOODLAWN 20 NEW CITY 20 WOODLAWN 20 NEW CITY 20 WOODLAWN | Partially Verified Partially Verified Verified Partially Verified Partially Verified Unverified Partially Verified Verified Verified Verified Verified Verified Unverified Unverified Unverified Unverified Unverified Unverified Unverified Unverified Unverified Unverified Unverified Unverified Unverified Unverified Unverified Unverified Unverified Unverified Unverified Unverified Unverified Unverified Unverified Unverified Unverified Unverified Unverified Unverified Unverified Unverified Unverified Unverified Unverified Unverified Unverified Unverified Unverified Unverified Unverified Unverified Unverified Unverified Unverified Unverified Unverified Unverified Unverified Unverified Unverified Unverified Unverified Unverified Unverified Unverified Unverified Unverified Unverified Unverified Unverified Unverified Unverified Unverified Unverified Unverified Unverified Unverified Unverified Unverified Unverified Unverified Unverified Unverified Unverified Unverified Unverified Unverified Unverified Unverified Unverified Unverified Unverified Unverified Unverified Unverified Unverified Unverified Unverified Unverified Unverified Unverified Unverified Unverified Unverified Unverified Unverified Unverified Unverified Unverified Unverified Unverified Unverified Unverified Unverified Unverified Unverified Unverified Unverified Unverified Unverified Unverified Unverified Unverified Unverified Unverified Unverified Unverified Unverified Unverified Unverified Unverified Unverified Unverified Unverified Unverified Unverified Unverified Unverified Unverified Unverified Unverified Unverified Unverified Unverified Unverified Unverified Unverified Unverified Unverified Unverified Unverified Unverified Unverified Unverified Unverified Unverified Unverified Unverified Unverified Unverified Unverified Unverified Unverified Unverified Unverified Unverified Unverified Un | 9/20/1976 - 5/28/2004 - 6/16/2004 - 3/31/1978 - |
| 20-21-120-008-0000 20-21-122-019-0000 20-12-122-019-0000 20-12-114-041-0000 20-21-113-002-0000 20-22-20-027-0000 20-15-401-011-0000 20-16-317-030-0000 20-16-317-030-0000 20-08-417-032-0000 20-08-411-016-0000 20-28-216-018-0000 20-28-216-018-0000 20-23-210-0000 20-23-109-0000 20-23-109-0000 20-23-109-002-0000 20-23-114-038-0000 20-23-114-038-0000 | 6558 S STEWART AVE 6066 S STATE ST 420 W 65TH ST 6359 S NORMAL BLUD 6520 S CHAMPLAIN AVE 6035 D R MARTIN LUTHER KING JR DR 6104 S STEWART AVE 6158 S INGLESIDE AVE 5322 S CARPENTER ST 5231 S CARPENTER ST 5231 S CARPENTER ST 6608 S RHODES AVE 5408 S LOOMIS BLVD 1433 E 65TH PL 6431 S ELLIS AVE 6419 S MARYLAND AVE 6349 S GREENWOOD AVE 6556 S INGLESIDE AVE | Owned by City | | RT-4 C1-2 RT-4 RT-4 RT-4 RM-5 RS-3 RM-5 RS-3 RT-4 RT-4 RT-4 RT-4 RT-4 RT-4 RT-4 RT-4 | 20 ENGLEWOOD 20 WASHINGTON PARK 20 ENGLEWOOD 20 ENGLEWOOD 20 WOODLAWN 20 WOODLAWN 20 ENGLEWOOD 20 WOODLAWN 20 ENGLEWOOD 20 WOODLAWN 20 NEW CITY 20 NEW CITY 20 NEW CITY 20 NEW CITY 20 WOODLAWN | Partially Verified Partially Verified Verified Partially Verified Partially Verified Unverified Partially Verified Verified Verified Verified Verified Unverified Unverified Unverified Unverified Unverified Unverified Unverified Unverified Unverified Unverified Unverified Unverified Unverified Unverified Unverified Unverified Unverified Unverified Unverified Unverified Unverified Unverified Unverified Unverified Unverified Unverified Unverified U | 9/20/1976 - 5/28/2004 - 6/16/2004 - 3/31/1978 - |
| 20-21-120-008-0000 20-21-122-019-0000 20-21-122-019-0000 20-21-114-041-0000 20-21-113-002-0000 20-12-113-002-0000 20-15-401-011-0000 20-16-317-030-0000 20-18-417-032-0000 20-08-417-032-0000 20-08-411-016-0000 20-22-226-018-0000 20-23-106-029-0000 20-23-106-029-0000 20-23-114-038-0000 20-23-114-038-0000 20-23-114-038-0000 20-23-114-038-0000 20-23-114-038-0000 20-23-114-038-0000 20-23-114-038-0000 20-23-114-038-0000 20-23-114-038-0000 20-23-114-038-0000 | 6558 S STEWART AVE 6066 S STATE ST 420 W 6571 ST 6359 S NORMAL BLVD 6520 S CHAMPLAIN AVE 6035 S DR MARTIN LUTHER KING JR DR 6104 S STEWART AVE 6158 S INGLESIDE AVE 5322 S CARPENTER ST 5221 S CARPENTER ST 5231 S CARPENTER ST 6608 S RHODES AVE 5408 S LOOMIS BLVD 1433 E 65TH PL 6431 S ELLIS AVE 6439 S GEENWOOD AVE 6349 S GREENWOOD AVE 6556 S INGLESIDE AVE 6310 S GREENWOOD AVE 61316 KERSENWOOD AVE | Owned by City | - - - - - - | RT-4 C1-2 RT-4 RT-4 RT-4 RM-5 RS-3 RM-5 RS-3 RT-4 RT-4 RT-4 RT-4 RT-4 RT-4 RT-4 RT-4 | 20 ENGLEWOOD 20 WASHINGTON PARK 20 ENGLEWOOD 20 ENGLEWOOD 20 WOODLAWN 20 WOODLAWN 20 ENGLEWOOD 20 WOODLAWN 20 NEW CITY 20 NEW CITY 20 WOODLAWN | Partially Verified Partially Verified Verified Partially Verified Partially Verified Unverified Partially Verified Verified Verified Verified Verified Unverified Unverified Unverified Unverified Unverified Unverified Unverified Unverified Unverified Unverified Unverified Unverified Unverified Unverified Unverified Unverified Unverified Unverified Unverified Unverified Unverified Unverified Unverified Unverified Unverified Unverified Unverified Unverified Unverified Unverified Unverified Unverified Unverified Unverified Unverified Unverified Unverified Unverified Unverified Unverified Unverified Unverified Unverified Unverified Unverified Unverified Unverified Unverified Unverified Unverified Unverified Unverified Unverified Unverified Unverified Unverified Unverified Unverified Unverified Unverified Unverified Unverified Unverified Unverified Unverified Unverified Unverified Unverified Unverified Unverified Unverified Unverified Unverified Unverified Unverified Unverified Unverified Unverified Unverified Unverified Unverified Unverified Unverified Unverified Unverified Unverified Unverified Unverified Unverified Unverified Unverified Unverified Unverified Unverified Unverified Unverified Unverified Unverified Unverified Unverified Unverified Unverified Unverified Unverified Unverified Unverified Unverified Unverified Unverified Unverified Unverified Unverified Unverified Unverified Unverified Unverified Unverified Unverified Unverified Unverified Unverified Unverified Unverified Unverified Unverified Unverified Unverified Unverified Unverified Unverified Unverified Unverified Unverified Unverified Unverified Unverified Unverified Unverified Unverified Unverified Unverified Unverified Unverified Unverified Unverified Unverified Unverified Unverified Unverified Unverified Unverified Unverified Unverified Unverified Unverified Unverified Unverified | 9/20/1976 - 5/28/2004 - 6/16/2004 - 3/31/1978 - 1/14/2002 - |
| 20-21-120-008-0000 20-21-122-019-0000 20-21-122-019-0000 20-21-114-041-0000 20-21-114-041-0000 20-12-130-0000 20-15-401-011-0000 20-16-317-030-0000 20-18-308-037-0000 20-08-417-032-0000 20-08-411-016-0000 20-08-319-021-0000 20-23-106-029-0000 20-23-106-029-0000 20-23-106-029-0000 20-23-106-039-0000 20-23-106-039-0000 20-23-106-039-0000 20-23-106-039-0000 20-23-106-039-0000 20-08-305-007-0000 | 6558 S STEWART AVE 6066 S STATE ST 420 W 6571 ST 6339 S NORMAL BLVD 6520 S CHAMPLAIN AVE 6035 S DR MARTIN LUTHER KING JR DR 6104 S STEWART AVE 6158 S INGLESIDE AVE 5322 S CARPENTER ST 5221 S CARPENTER ST 5221 S CARPENTER ST 5231 S CARPENTER ST 6608 S RHODES AVE 5408 S LOOMIS BLVD 1433 E 6571 PL 6431 S ELLIS AVE 6419 S MARYLAND AVE 6539 S GREENWOOD AVE 6556 S INGLESIDE AVE 6310 S GREENWOOD AVE 134 E 6580 ST 1340 W 51ST ST | Owned by City | | RT-4 C1-2 RT-4 RT-4 RT-4 RT-5 RS-3 RM-5 RS-3 RT-4 RT-4 RT-4 RT-4 RT-4 RT-4 RT-4 RT-4 | 20 ENGLEWOOD 20 WASHINGTON PARK 20 ENGLEWOOD 20 ENGLEWOOD 20 ENGLEWOOD 20 WOODLAWN 20 ENGLEWOOD 20 WOODLAWN 20 ENGLEWOOD 20 WOODLAWN 20 NEW CITY 20 NEW CITY 20 WOODLAWN 20 NEW CITY 20 WOODLAWN 20 NEW CITY | Partially Verified Partially Verified Verified Partially Verified Partially Verified Unverified Partially Verified Verified Verified Verified Verified Unverified Unverified Unverified Unverified Unverified Unverified Unverified Unverified Unverified Unverified Unverified Unverified Unverified Unverified Unverified Unverified Unverified Unverified Unverified Unverified Unverified Unverified Unverified Unverified Unverified Unverified Unverified Unverified Unverified Unverified Unverified Unverified Unverified Unverified Unverified Unverified Unverified Unverified Unverified Unverified Unverified Unverified Unverified Unverified Unverified Unverified Unverified Unverified Unverified Unverified Unverified Unverified Unverified Unverified Unverified Unverified Unverified Unverified Unverified Unverified Unverified Unverified Unverified Unverified Unverified Unverified Unverified Unverified Unverified Unverified Unverified Unverified Unverified Unverified Unverified Unverified Unverified Unverified Unverified Unverified Unverified Unverified Unverified Unverified Unverified Unverified Unverified Unverified Unverified Unverified Unverified Unverified Unverified Unverified Unverified Unverified Unverified Unverified Unverified Unverified Unverified Unverified Unverified Unverified Unverified Unverified Unverified Unverified Unverified Unverified Unverified Unverified Unverified Unverified Unverified Unverified Unverified Unverified Unverified Unverified Unverified Unverified Unverified Unverified Unverified Unverified Unverified Unverified Unverified Unverified Unverified Unverified Unverified Unverified Unverified Unverified Unverified Unverified Unverified Unverified Unverified Unverified Unverified Unverified Unverified Unverified Unverified Unverified Unverified Unverified Unverified Unverified Unverified Unverified Unverified Unverified Unverified | 9/20/1976 - 5/28/2004 - 6/16/2004 - 3/31/1978 - |
| 20-21-120-008-0000 20-21-122-019-0000 20-21-122-019-0000 20-21-114-041-0000 20-21-113-002-0000 20-22-20-0027-0000 20-15-401-011-0000 20-16-317-030-0000 20-16-317-030-0000 20-08-417-032-0000 20-08-411-016-0000 20-23-216-018-0000 20-23-216-018-0000 20-23-103-007-0000 20-23-109-002-0000 20-23-109-002-0000 20-23-106-039-0000 20-13-109-0000 20-13-109-0000 20-13-109-0000 20-13-109-00000 20-13-109-00000 20-15-113-018-0000 | 6558 S STEWART AVE 6066 S STATE ST 420 W 65TH ST 6359 S NORMAL BLUD 6520 S CHAMPLAIN AVE 6035 D R MARTIN LUTHER KING JR DR 6104 S STEWART AVE 6158 S INGLESIDE AVE 5322 S CARPENTER ST 5231 S CARPENTER ST 5231 S CARPENTER ST 6608 S RHODES AVE 5408 S LOOMIS BLVD 1433 E 65TH PL 6431 S ELLIS AVE 6419 S MARYLAND AVE 6349 S GREENWOOD AVE 6349 S GREENWOOD AVE 6310 S GREENWOOD AVE 1134 E 63RD ST 1307 W 51ST ST 5755 S STATE ST | Owned by City | | RT-4 C1-2 RT-4 RT-4 RT-4 RM-5 RS-3 RM-5 RS-3 RT-4 RT-4 RT-4 RT-4 RT-4 RT-4 RT-4 RT-4 | 20 ENGLEWOOD 20 WASHINGTON PARK 20 ENGLEWOOD 20 ENGLEWOOD 20 WOODLAWN 20 WOODLAWN 20 ENGLEWOOD 20 WOODLAWN 20 ENGLEWOOD 20 WOODLAWN 20 NEW CITY 20 NEW CITY 20 NEW CITY 20 WOODLAWN 20 NEW CITY 20 WASHINGTON PARK | Partially Verified Partially Verified Verified Partially Verified Partially Verified Unverified Unverified Verified Verified Verified Verified Unverified Unverified Unverified Unverified Unverified Unverified Unverified Unverified Unverified Unverified Unverified Unverified Unverified Unverified Unverified Unverified Unverified Unverified Unverified Unverified Unverified Unverified Unverified Unverified Unverified Unverified Unverified Unverified Unverified Unverified Unverified Unverified Unverified Unverified Unverified Unverified Unverified Unverified Unverified Unverified Unverified Unverified Unverified Unverified Unverified Unverified Unverified Unverified Unverified Unverified Unverified Unverified Unverified Unverified Unverified Unverified Unverified Unverified Unverified Unverified Unverified Unverified Unverified Unverified Unverified Unverified Unverified Unverified Unverified Unverified Unverified Unverified Unverified Unverified Unverified Unverified Unverified Unverified Unverified Unverified Unverified Unverified Unverified Unverified Unverified Unverified Unverified Unverified Unverified Unverified Unverified Unverified Unverified Unverified Unverified Unverified Unverified Unverified Unverified Unverified Unverified Unverified Unverified Unverified Unverified Unverified Unverified Unverified Unverified Unverified Unverified Unverified Unverified Unverified Unverified Unverified Unverified Unverified Unverified Unverified Unverified Unverified Unverified Unverified Unverified Unverified Unverified Unverified Unverified Unverified Unverified Unverified Unverified Unverified Unverified Unverified Unverified Unverified Unverified Unverified Unverified Unverified Unverified Unverified Unverified Unverified Unverified Unverified Unverified Unverified Unverified Unverified Unverified Unverified Unverified Unverified Unverified Unverifi | 9/20/1976 - 5/28/2004 - 6/16/2004 - 3/31/1978 - 1/14/2002 - |
| 20-21-120-008-0000 20-21-122-019-0000 20-21-124-019-0000 20-21-114-041-0000 20-21-113-002-0000 20-15-401-011-0000 20-15-401-011-0000 20-16-317-030-0000 20-18-319-037-0000 20-08-411-016-0000 20-08-411-016-0000 20-08-419-032-0000 20-08-319-021-0000 20-23-106-029-0000 20-23-106-029-0000 20-23-114-038-0000 20-23-114-038-0000 20-23-114-038-0000 20-23-116-039-0000 20-23-116-039-0000 20-23-116-039-0000 20-15-113-018-0000 20-15-113-018-0000 20-15-113-018-0000 | 6558 S STEWART AVE 6066 S STATE ST 420 W 6571 ST 6359 S NORMAL BLVD 6520 S CHAMPLAIN AVE 6035 D S MARTIN LUTHER KING JR DR 6104 S STEWART AVE 6158 S INGLESIDE AVE 5322 S CARPENTER ST 5231 S CARPENTER ST 5231 S CARPENTER ST 6608 S RHODES AVE 5408 S LOOMIS BLVD 1433 E 65TH PL 6431 S ELLIS AVE 6431 S ELLIS AVE 6349 S GREENWOOD AVE 6349 S GREENWOOD AVE 6310 S GREENWOOD AVE 1134 E 63RD ST 1307 W 515T ST 5755 S STATE ST 5755 S STATE ST | Owned by City | | RT-4 C1-2 RT-4 RT-4 RT-4 RT-5 RS-3 RM-5 RS-3 RT-4 RT-4 RT-4 RT-4 RT-4 RT-4 RT-4 RT-4 | 20 ENGLEWOOD 20 WASHINGTON PARK 20 ENGLEWOOD 20 ENGLEWOOD 20 WOODLAWN 20 WOODLAWN 20 ENGLEWOOD 20 WOODLAWN 20 NEW CITY 20 NEW CITY 20 WOODLAWN 20 WOOD | Partially Verified Partially Verified Verified Partially Verified Partially Verified Unverified Partially Verified Verified Verified Verified Verified Unverified Unverified Unverified Unverified Unverified Unverified Unverified Unverified Unverified Unverified Unverified Unverified Unverified Unverified Unverified Unverified Unverified Unverified Unverified Unverified Unverified Unverified Unverified Unverified Unverified Unverified Unverified Unverified Unverified Unverified Unverified Unverified Unverified Unverified Unverified Unverified Unverified Unverified Unverified Unverified Unverified Unverified Unverified Unverified Unverified Unverified Unverified Unverified Unverified Unverified Unverified Unverified Unverified Unverified Unverified Unverified Unverified Unverified Unverified Unverified Unverified Unverified Unverified Unverified Unverified Unverified Unverified Unverified Unverified Unverified Unverified Unverified Unverified Unverified Unverified Unverified Unverified Unverified Unverified Unverified Unverified Unverified Unverified Unverified Unverified Unverified Unverified Unverified Unverified Unverified Unverified Unverified Unverified Unverified Unverified Unverified Unverified Unverified Unverified Unverified Unverified Unverified Unverified Unverified Unverified Unverified Unverified Unverified Unverified Unverified Unverified Unverified Unverified Unverified Unverified Unverified Unverified Unverified Unverified Unverified Unverified Unverified Unverified Unverified Unverified Unverified Unverified Unverified Unverified Unverified Unverified Unverified Unverified Unverified Unverified Unverified Unverified Unverified Unverified Unverified Unverified Unverified Unverified Unverified Unverified Unverified Unverified Unverified Unverified Unverified Unverified Unverified Unverified Unverified Unverified Unverified Unverified | 9/20/1976 - 5/28/2004 - 6/16/2004 - 3/31/1978 - 1/14/2002 - |
| 20-21-120-008-0000 20-21-122-019-0000 20-21-122-019-0000 20-21-114-041-0000 20-21-113-002-0000 20-22-20-0027-0000 20-15-401-011-0000 20-16-317-030-0000 20-16-317-030-0000 20-08-417-032-0000 20-08-411-016-0000 20-23-216-018-0000 20-23-216-018-0000 20-23-103-007-0000 20-23-109-002-0000 20-23-109-002-0000 20-23-106-039-0000 20-13-109-0000 20-13-109-0000 20-13-109-0000 20-13-109-00000 20-13-109-00000 20-15-113-018-0000 | 6558 S STEWART AVE 6066 S STATE ST 420 W 65TH ST 6359 S NORMAL BLUD 6520 S CHAMPLAIN AVE 6035 D R MARTIN LUTHER KING JR DR 6104 S STEWART AVE 6158 S INGLESIDE AVE 5322 S CARPENTER ST 5231 S CARPENTER ST 5231 S CARPENTER ST 6608 S RHODES AVE 5408 S LOOMIS BLVD 1433 E 65TH PL 6431 S ELLIS AVE 6419 S MARYLAND AVE 6349 S GREENWOOD AVE 6349 S GREENWOOD AVE 6310 S GREENWOOD AVE 1134 E 63RD ST 1307 W 51ST ST 5755 S STATE ST | Owned by City | | RT-4 C1-2 RT-4 RT-4 RT-4 RT-5 RS-3 RS-3 RS-3 RS-3 RT-4 RT-4 RT-4 RT-4 RT-4 RT-4 RT-4 RT-4 | 20 ENGLEWOOD 20 WASHINGTON PARK 20 ENGLEWOOD 20 ENGLEWOOD 20 WOODLAWN 20 WOODLAWN 20 ENGLEWOOD 20 WOODLAWN 20 ENGLEWOOD 20 WOODLAWN 20 NEW CITY 20 NEW CITY 20 NEW CITY 20 WOODLAWN 20 NEW CITY 20 WASHINGTON PARK | Partially Verified Partially Verified Verified Partially Verified Partially Verified Unverified Unverified Verified Verified Verified Verified Unverified Unverified Unverified Unverified Unverified Unverified Unverified Unverified Unverified Unverified Unverified Unverified Unverified Unverified Unverified Unverified Unverified Unverified Unverified Unverified Unverified Unverified Unverified Unverified Unverified Unverified Unverified Unverified Unverified Unverified Unverified Unverified Unverified Unverified Unverified Unverified Unverified Unverified Unverified Unverified Unverified Unverified Unverified Unverified Unverified Unverified Unverified Unverified Unverified Unverified Unverified Unverified Unverified Unverified Unverified Unverified Unverified Unverified Unverified Unverified Unverified Unverified Unverified Unverified Unverified Unverified Unverified Unverified Unverified Unverified Unverified Unverified Unverified Unverified Unverified Unverified Unverified Unverified Unverified Unverified Unverified Unverified Unverified Unverified Unverified Unverified Unverified Unverified Unverified Unverified Unverified Unverified Unverified Unverified Unverified Unverified Unverified Unverified Unverified Unverified Unverified Unverified Unverified Unverified Unverified Unverified Unverified Unverified Unverified Unverified Unverified Unverified Unverified Unverified Unverified Unverified Unverified Unverified Unverified Unverified Unverified Unverified Unverified Unverified Unverified Unverified Unverified Unverified Unverified Unverified Unverified Unverified Unverified Unverified Unverified Unverified Unverified Unverified Unverified Unverified Unverified Unverified Unverified Unverified Unverified Unverified Unverified Unverified Unverified Unverified Unverified Unverified Unverified Unverified Unverified Unverified Unverified Unverifi | 9/20/1976 - 5/28/2004 - 6/16/2004 - 3/31/1978 - 1/14/2002 - |
| 20-21-120-008-0000 20-21-122-019-0000 20-21-122-019-0000 20-21-114-041-0000 20-21-114-041-0000 20-21-13-002-0000 20-15-401-011-0000 20-16-317-030-0000 20-18-308-037-0000 20-08-417-032-0000 20-08-411-016-0000 20-28-226-018-0000 20-28-319-021-0000 20-23-106-029-0000 20-23-106-029-0000 20-23-106-039-0000 20-23-106-039-0000 20-23-106-039-0000 20-15-113-018-0000 20-15-113-018-0000 20-15-113-018-0000 20-15-113-018-0000 20-16-213-012-0000 | 6558 S STEWART AVE 6066 S STATE ST 420 W 65TH ST 6359 S NORMAL BLVD 6520 S CHAMPLAIN AVE 6035 S DR MARTIN LUTHER KING JR DR 6104 S STEWART AVE 6158 S INGLESIDE AVE 5322 S CARPENTER ST 5231 S CARPENTER ST 6608 S RHODES AVE 5408 S LOOMIS BLVD 1433 E 65TH PL 6431 S ELIIS AVE 6419 S MARYLAND AVE 6349 S GREENWOOD AVE 6536 S INGLESIDE AVE 1334 E 63RD ST 1307 W 51ST ST 5755 S STATE ST 57551 S PRAIRIE AVE 5729 S LA SALLE ST | Owned by City | | RT-4 C1-2 RT-4 RT-4 RT-4 RT-5 RS-3 RS-3 RS-3 RS-3 RS-3 RT-4 RT-4 RT-4 RT-4 RT-4 RT-4 RT-4 RT-4 | 20 ENGLEWOOD 20 WASHINGTON PARK 20 ENGLEWOOD 20 ENGLEWOOD 20 ENGLEWOOD 20 WOODLAWN 20 WOODLAWN 20 ENGLEWOOD 20 WOODLAWN 20 NEW CITY 20 NEW CITY 20 WOODLAWN 20 NEW CITY 20 WOODLAWN 20 NEW CITY 20 WASHINGTON PARK 20 WASHINGTON PARK 20 ENGLEWOOD | Partially Verified Partially Verified Verified Partially Verified Partially Verified Unverified Partially Verified Verified Verified Verified Verified Unverified Unverified Unverified Unverified Unverified Unverified Unverified Unverified Unverified Unverified Unverified Unverified Unverified Unverified Unverified Unverified Unverified Unverified Unverified Unverified Unverified Unverified Unverified Unverified Unverified Unverified Unverified Unverified Unverified Unverified Unverified Unverified Unverified Unverified Unverified Unverified Unverified Unverified Unverified Unverified Unverified Unverified Unverified Unverified Unverified Unverified Unverified Unverified Unverified Unverified Unverified Unverified Unverified Unverified Unverified Unverified Unverified Unverified Unverified Unverified Unverified Unverified Unverified Unverified Unverified Unverified Unverified Unverified Unverified Unverified Unverified Unverified Unverified Unverified Unverified Unverified Unverified Unverified Unverified Unverified Unverified Unverified Unverified Unverified Unverified Unverified Unverified Unverified Unverified Unverified Unverified Unverified Unverified Unverified Unverified Unverified Unverified Unverified Unverified Unverified Unverified Unverified Unverified Unverified Unverified Unverified Unverified Unverified Unverified Unverified Unverified Unverified Unverified Unverified Unverified Unverified Unverified Unverified Unverified Unverified Unverified Unverified Unverified Unverified Unverified Unverified Unverified Unverified Unverified Unverified Unverified Unverified Unverified Unverified Unverified Unverified Unverified Unverified Unverified Unverified Unverified Unverified Unverified Unverified Unverified Unverified Unverified Unverified Unverified Unverified Unverified Unverified Unverified Unverified Unverified Unverified Unverified | 9/20/1976 - 5/28/2004 - 6/16/2004 - 3/31/1978 - 1/14/2002 |
| 20-21-120-008-0000 20-21-122-019-0000 20-21-122-019-0000 20-21-114-041-0000 20-21-113-002-0000 20-22-20-027-0000 20-15-401-011-0000 20-16-317-030-0000 20-16-317-030-0000 20-08-417-032-0000 20-08-411-016-0000 20-08-411-016-0000 20-23-220-011-0000 20-23-210-0000 20-23-220-011-0000 20-23-103-007-0000 20-23-109-002-0000 20-23-109-002-0000 20-23-109-002-0000 20-15-113-018-0000 20-15-117-011-0000 20-16-213-012-0000 20-16-217-001-0000 | 6558 S STEWART AVE 6066 S STATE ST 420 W 65TH ST 6359 S NORMAL BLVD 6520 S CHAMPLAIN AVE 6035 D R MARTIN LUTHER KING JR DR 6104 S STEWART AVE 6158 S INGLESIDE AVE 5322 S CARPENTER ST 5221 S CARPENTER ST 5231 S CARPENTER ST 6608 S RHODES AVE 5408 S LOOMIS BLVD 1433 E 65TH PL 6431 S ELLIS AVE 64419 S MARYLAND AVE 6349 S GREENWOOD AVE 6349 S GREENWOOD AVE 6349 S GREENWOOD AVE 1134 E 63RD ST 1307 W 51ST ST 5755 S STATE ST 5751 S PRAIRIE AVE 5729 S LA SALLE ST 5801 S PRINCETON AVE | Owned by City | | RT-4 C1-2 RT-4 RT-4 RT-4 RT-5 RS-3 RM-5 RS-3 RS-3 RT-4 RT-4 RT-4 RT-4 RT-4 RT-4 RT-4 RT-4 | 20 ENGLEWOOD 20 WASHINGTON PARK 20 ENGLEWOOD 20 ENGLEWOOD 20 WOODLAWN 20 WOODLAWN 20 ENGLEWOOD 20 WOODLAWN 20 ENGLEWOOD 20 WOODLAWN 20 NEW CITY 20 WOODLAWN 20 WOO | Partially Verified Partially Verified Verified Verified Invertified Unverified Unverified Unverified Verified Verified Verified Verified Verified Verified Verified Unverified | 9/20/1976 - 5/28/2004 - 6/16/2004 - 3/31/1978 - 1/14/2002 |
| 20-21-120-008-0000 20-21-122-019-0000 20-12-122-019-0000 20-12-114-041-0000 20-21-114-041-0000 20-21-113-002-0000 20-12-20-002-0000 20-15-401-011-0000 20-16-317-030-0000 20-16-317-030-0000 20-08-411-016-0000 20-08-411-016-0000 20-08-319-021-0000 20-23-106-029-0000 20-23-109-0000 20-23-109-0000 20-23-109-0000 20-23-109-0000 20-13-113-018-0000 20-15-117-011-0000 20-15-117-011-0000 20-16-217-001-0000 20-16-217-001-0000 20-16-217-001-0000 20-16-217-001-0000 20-16-217-001-0000 20-16-217-001-0000 20-16-217-001-0000 20-16-117-001-0000 20-16-117-001-0000 20-16-117-001-0000 20-16-117-001-0000 20-16-117-001-0000 20-16-117-001-0000 20-16-117-001-0000 20-16-117-001-0000 20-16-117-003-0000 20-15-112-1023-0000 | 6558 S STEWART AVE 6066 S STATE ST 420 W 65TH ST 6359 S NORMAL BLVD 6520 S CHAMPLAIN AVE 6035 D S MARTIN LUTHER KING JR DR 6104 S STEWART AVE 6138 S INGLESIDE AVE 5322 S CARPENTER ST 5231 S CARPENTER ST 5231 S CARPENTER ST 6608 S RHODES AVE 5408 S LOOMIS BLVD 1433 E 65TH PL 6431 S ELLIS AVE 64419 S MARYLAND AVE 6349 S GREENWOOD AVE 6349 S GREENWOOD AVE 1134 E 63RD ST 1307 W 51ST ST 5751 S PRAIRIE AVE 5751 S PRAIRIE AVE 5791 S PRAIRIE AVE 5529 S LA SALLE ST 5801 S PRINCETON AVE 5529 S STEWART AVE 6138 S PRINCETON AVE 5530 S INDIANA AVE | Owned by City | | RT-4 C1-2 RT-4 RT-4 RT-4 RT-5 RS-3 RM-5 RS-3 RS-3 RT-4 RT-4 RM-5 RT-4 RT-4 RT-4 RT-4 RT-4 RT-4 RT-4 RT-4 | 20 ENGLEWOOD 20 WASHINGTON PARK 20 ENGLEWOOD 20 ENGLEWOOD 20 WOODLAWN 20 WOODLAWN 20 ENGLEWOOD 20 WOODLAWN 20 ENGLEWOOD 20 WOODLAWN 20 NEW CITY 20 WOODLAWN 20 ENGLEWOOD 20 ENGLEWOOD 20 ENGLEWOOD 20 ENGLEWOOD 20 ENGLEWOOD 20 WASHINGTON PARK | Partially Verified Partially Verified Verified Verified Invertified Unverified Unverified Unverified Verified Verified Verified Verified Verified Verified Verified Unverified | 9/20/1976 - 5/28/2004 - 6/16/2004 - 3/31/1978 - 1/14/2002 |
| 20-21-120-008-0000 20-21-122-019-0000 20-21-122-019-0000 20-21-114-041-0000 20-21-114-041-0000 20-21-13-002-0000 20-15-401-011-0000 20-16-317-030-0000 20-16-317-030-0000 20-18-319-03000 20-08-411-016-0000 20-28-210-110-0000 20-28-210-0000 20-23-106-029-0000 20-23-106-039-0000 20-23-106-039-0000 20-23-106-039-0000 20-23-106-039-0000 20-23-106-039-0000 20-15-113-018-0000 20-16-213-011-0000 20-16-213-011-0000 20-16-213-011-0000 20-16-217-001-0000 20-16-217-001-0000 20-16-217-001-0000 20-16-117-001-0000 20-16-117-001-0000 20-16-117-001-0000 20-16-117-001-0000 20-15-111-012-00000 20-15-111-012-00000 20-15-111-012-00000 20-15-111-012-00000 20-15-111-012-00000 20-15-111-012-00000 20-15-111-012-00000 20-15-111-012-00000 20-15-111-012-00000 20-15-111-012-00000 | 6558 S STEWART AVE 6066 S STATE ST 420 W 6571 ST 6339 S NORMAL BLVD 6520 S CHAMPLAIN AVE 6035 D R MARTIN LUTHER KING JR DR 6104 S STEWART AVE 6138 S INGLESIDE AVE 5322 S CARPENTER ST 5231 S CARPENTER ST 5231 S CARPENTER ST 6608 S RHODES AVE 5408 S LOOMIS BLVD 1433 E 65TH PL 6431 S ELLIS AVE 6431 S ELLIS AVE 6349 S GREENWOOD AVE 6349 S GREENWOOD AVE 6349 S GREENWOOD AVE 1134 E 63RD ST 1307 W 51ST ST 5755 S STATE ST 5751 S PRAIRIE AVE 5729 S LA SALLE ST 5801 S PRINCETON AVE 5529 S STEWART AVE 6138 S PRINCETON AVE 5530 S INDIANA AVE | Owned by City | | RT-4 C1-2 RT-4 RT-4 RT-4 RT-5 RS-3 RS-3 RS-3 RS-3 RT-4 RT-4 RT-4 RT-4 RT-4 RT-4 RT-4 RT-4 | 20 ENGLEWOOD 20 WASHINGTON PARK 20 ENGLEWOOD 20 ENGLEWOOD 20 WOODLAWN 20 ENGLEWOOD 20 WOODLAWN 20 ENGLEWOOD 20 WOODLAWN 20 NEW CITY 20 WOODLAWN 20 ENGLEWOOD 20 WASHINGTON PARK | Partially Verified Partially Verified Verified Verified Inverified Unverified Unverified Verified Verified Verified Verified Verified Verified Verified Unverified | 9/20/1976 - 5/28/2004 - 6/16/2004 - 3/31/1978 - 1/14/2002 |
| 20-21-120-008-0000 20-21-122-013-0000 20-21-122-013-0000 20-21-114-041-0000 20-21-114-041-0000 20-21-113-002-0000 20-15-401-011-0000 20-16-317-030-0000 20-18-401-011-0000 20-08-417-032-0000 20-08-417-032-0000 20-08-419-010-0000 20-23-226-018-0000 20-23-106-029-0000 20-23-106-029-0000 20-23-106-029-0000 20-23-106-029-0000 20-23-106-029-0000 20-23-106-029-0000 20-23-106-029-0000 20-23-106-029-0000 20-23-106-029-0000 20-15-113-018-0000 20-16-217-001-0000 20-16-217-001-0000 20-16-217-001-0000 20-16-217-001-0000 20-16-112-001-0000 20-16-112-001-0000 20-16-112-001-0000 20-16-112-001-0000 20-16-112-001-0000 20-15-112-003-0000 20-15-112-003-0000 20-15-112-003-0000 20-15-112-003-0000 20-15-112-003-0000 20-15-315-016-0000 | 6558 S STEWART AVE 6066 S STATE ST 420 W 65TH ST 6359 S NORMAL BLVD 6520 S CHAMPLAIN AVE 6035 S DR MARTIN LUTHER KING JR DR 6104 S STEWART AVE 6158 S INGLESIDE AVE 5322 S CARPENTER ST 5231 S CARPENTER ST 5231 S CARPENTER ST 6608 S RHODES AVE 5408 S LOOMIS BLVD 1433 E 65TH PL 6431 S ELIIS AVE 6419 S MARYLAND AVE 6349 S GREENWOOD AVE 6556 S INGLESIDE AVE 6310 S GREENWOOD AVE 134 E 63RD ST 1307 W 51ST ST 5755 S STATE ST 5751 S PRAIRIE AVE 5729 S LA SALLE ST 5801 S PRINCETON AVE 5830 S INDIANA AVE 6125 S INDIANA AVE | Owned by City | | RT-4 C1-2 RT-4 RT-4 RT-4 RT-4 RT-5 RS-3 RM-5 RS-3 RS-3 RT-4 RT-4 RT-4 RT-4 RT-4 RT-4 RT-2 B1-2 B3-2 B1-2 B3-2 B1-2 B3-3 RS-3 RS-3 RS-3 RS-3 RS-3 RS-3 RM-5 RM-5 RM-5 | 20 ENGLEWOOD 20 WASHINGTON PARK 20 ENGLEWOOD 20 ENGLEWOOD 20 WOODLAWN 20 ENGLEWOOD 20 WOODLAWN 20 ENGLEWOOD 20 WOODLAWN 20 NEW CITY 20 NEW CITY 20 WOODLAWN 20 ENGLEWOOD 20 WASHINGTON PARK 20 WASHINGTON PARK 20 WASHINGTON PARK | Partially Verified Partially Verified Verified Verified Inverified Unverified Unverified Unverified Verified Verified Verified Verified Verified Verified Verified Verified Unverified | 9/20/1976 - 5/28/2004 - 6/16/2004 - 3/31/1978 - 1/14/2002 |
| 20-21-120-008-0000 20-21-122-019-0000 20-12-122-019-0000 20-12-114-041-0000 20-21-114-041-0000 20-21-113-002-0000 20-15-401-011-0000 20-16-317-030-0000 20-16-317-030-0000 20-08-411-016-0000 20-08-411-016-0000 20-08-319-021-0000 20-23-210-011-0000 20-23-103-007-0000 20-23-103-007-0000 20-23-103-007-0000 20-23-103-007-0000 20-15-113-018-0000 20-15-117-011-0000 20-16-217-001-0000 20-16-217-001-0000 20-16-217-001-0000 20-16-217-001-0000 20-16-217-001-0000 20-16-217-001-0000 20-16-217-001-0000 20-16-314-005-0000 20-15-314-058-0000 20-15-314-058-0000 20-15-314-058-0000 20-15-314-058-0000 20-15-314-058-0000 20-15-314-058-0000 20-15-314-058-0000 20-15-314-058-0000 20-15-314-058-0000 20-15-313-016-0000 | 6558 S STEWART AVE 6066 S STATE ST 420 W 65TH ST 6359 S NORMAL BLVD 6520 S CHAMPLAIN AVE 6035 D R MARTIN LUTHER KING JR DR 6104 S STEWART AVE 6158 S INGLESIDE AVE 5322 S CARPENTER ST 5231 S CARPENTER ST 5231 S CARPENTER ST 6608 S RHODES AVE 5408 S LOOMIS BLVD 1433 E 65TH PL 6431 S ELLIS AVE 64419 S MARYLAND AVE 6349 S GREENWOOD AVE 6349 S GREENWOOD AVE 1134 E 63RD ST 1307 W 51ST ST 5751 S PRAIRIE AVE 5751 S PRAIRIE AVE 5729 S LA SALLE ST 5801 S PRINCETON AVE 5529 S STEWART AVE 6138 S PRINCETON AVE 5530 S INDIANA AVE 6125 S INDIANA AVE 6125 S INDIANA AVE 6215 S INDIANA AVE 6215 SINDIANA AVE 6215 SINDIANA AVE | Owned by City | | RT-4 C1-2 RT-4 RT-4 RT-4 RT-5 RS-3 RM-5 RS-3 RS-3 RT-4 RM-5 RT-4 RM-5 RT-4 RT-4 RT-4 RT-4 RT-4 RT-2 B3-2 B3-2 B3-2 B3-2 B3-3 RS-3 RS-3 RS-3 RS-3 RS-3 RS-3 RS-3 R | 20 ENGLEWOOD 20 WASHINGTON PARK 20 ENGLEWOOD 20 ENGLEWOOD 20 ENGLEWOOD 20 WOODLAWN 20 ENGLEWOOD 20 WOODLAWN 20 ENGLEWOOD 20 WOODLAWN 20 NEW CITY 20 WOODLAWN 20 ENGLEWOOD 20 ENGLEWOOD 20 ENGLEWOOD 20 ENGLEWOOD 20 ENGLEWOOD 20 ENGLEWOOD 20 WASHINGTON PARK | Partially Verified Partially Verified Verified Verified Partially Verified Inverified Unverified Unverified Unverified Verified Verified Verified Verified Verified Verified Unverified | 9/20/1976 - 5/28/2004 - 6/16/2004 - 3/31/1978 - 1/14/2002 |
| 20-21-120-008-0000 20-21-122-019-0000 20-21-122-019-0000 20-21-114-041-0000 20-21-114-041-0000 20-21-13-002-0000 20-15-401-011-0000 20-16-317-030-0000 20-16-317-030-0000 20-08-417-032-0000 20-08-411-016-0000 20-22-226-018-0000 20-23-103-001-0000 20-23-103-007-0000 20-23-103-007-0000 20-23-103-007-0000 20-23-104-007-0000 20-23-106-019-0000 20-23-106-019-0000 20-23-106-019-0000 20-23-106-019-0000 20-16-213-011-0000 20-16-213-011-0000 20-16-213-011-0000 20-16-213-011-0000 20-16-213-011-0000 20-16-313-015-0000 20-15-315-016-0000 20-15-315-016-0000 20-15-315-016-0000 20-15-315-016-0000 20-15-124-003-0000 | 6558 S STEWART AVE 6066 S STATE ST 420 W 65TH ST 6359 S NORMAL BLVD 6520 S CHAMPLAIN AVE 6035 D R MARTIN LUTHER KING JR DR 6104 S STEWART AVE 6158 S INGLESIDE AVE 5322 S CARPENTER ST 5231 S CARPENTER ST 5231 S CARPENTER ST 6608 S HOODES AVE 5408 S LOOMIS BLVD 1433 E 65TH PL 6431 S ELLIS AVE 6431 S ELLIS AVE 6439 S RERENWOOD AVE 6349 S GREENWOOD AVE 6349 S GREENWOOD AVE 1334 E 63RD ST 1307 W 51ST ST 5755 S STATE ST 5751 S PRAIRIE AVE 5729 S LA SALLE ST 5801 S PRINCETON AVE 5830 S INDLECTON AVE 5830 S INDLECTON AVE 5830 S INDLANA AVE 6125 S INDLANA AVE 6125 S INDLANA AVE 6217 S INDLANA AVE 5828 S CALUMET AVE 5815 S CALUMET AVE | Owned by City | | RT-4 C1-2 RT-4 RT-4 RT-4 RT-5 RS-3 RS-3 RS-3 RS-3 RT-4 RT-4 RT-4 RT-4 RT-4 RT-4 RT-4 RT-4 | 20 ENGLEWOOD 20 WASHINGTON PARK 20 ENGLEWOOD 20 ENGLEWOOD 20 WOODLAWN 20 ENGLEWOOD 20 WOODLAWN 20 ENGLEWOOD 20 WOODLAWN 20 NEW CITY 20 WOODLAWN 20 ENGLEWOOD 20 ENGLEWOOD 20 ENGLEWOOD 20 ENGLEWOOD 20 ENGLEWOOD 20 ENGLEWOOD 20 WASHINGTON PARK | Partially Verified Partially Verified Verified Verified Unverified Unverified Verified Verified Verified Verified Verified Verified Verified Verified Verified Unverified | 9/20/1976 - 5/28/2004 - 6/16/2004 - 3/31/1978 - 1/14/2002 |
| 20-21-120-008-0000 20-21-122-013-0000 20-21-122-013-0000 20-21-114-041-0000 20-21-114-041-0000 20-21-113-002-0000 20-15-401-011-0000 20-16-317-030-0000 20-16-317-030-0000 20-08-417-032-0000 20-08-417-032-0000 20-08-417-032-0000 20-08-319-021-0000 20-23-106-029-0000 20-23-106-029-0000 20-23-106-029-0000 20-23-106-029-0000 20-23-106-029-0000 20-23-106-029-0000 20-15-113-018-0000 20-16-113-018-0000 20-16-217-001-0000 20-16-217-001-0000 20-16-217-001-0000 20-16-217-001-0000 20-16-217-001-0000 20-16-13-012-0000 20-15-13-016-0000 20-15-13-016-0000 20-15-13-016-0000 20-15-13-016-0000 20-15-13-016-0000 20-15-13-016-0000 20-15-13-016-0000 20-15-13-016-0000 20-15-13-016-0000 20-15-12-03-0000 20-15-12-03-0000 20-15-12-03-00000 20-15-12-03-00000 20-15-12-03-00000 20-15-12-03-00000 20-15-12-03-00000 20-15-12-03-00000 20-15-12-03-00000 20-15-12-03-00000 20-15-12-03-00000 20-15-12-03-00000 20-15-12-03-00000 | 6558 S STEWART AVE 6066 S STATE ST 420 W 65TH ST 6359 S NORMAL BLVD 6520 S CHAMPLAIN AVE 6035 S DR MARTIN LUTHER KING JR DR 6104 S STEWART AVE 6158 S INGLESIDE AVE 5322 S CARPENTER ST 5231 S CARPENTER ST 5231 S CARPENTER ST 6608 S RHODES AVE 5408 S LOOMIS BLVD 1433 E 65TH PL 6431 S ELIJS AVE 6419 S MARYLAND AVE 6349 S GREENWOOD AVE 6536 S INGLESIDE AVE 6310 S GREENWOOD AVE 6310 S GREENWOOD AVE 6315 S ELIS AVE 6310 S GREENWOOD AVE 6315 S FRAITS ST 5755 S STATE ST 5755 S STATE ST 5755 S STATE ST 5755 S STATE ST 5751 S PRAIRIE AVE 5829 S STEWART AVE 6138 S PRINCETON AVE 5830 S INDIANA AVE 6217 S INDIANA AVE 6217 S INDIANA AVE 6217 S INDIANA AVE 5828 S CALUMET AVE 58315 C CALUMET AVE 58315 C CALUMET AVE 58315 C CALUMET AVE 58315 C CALUMET AVE | Owned by City | | RT-4 C1-2 RT-4 RT-4 RT-4 RT-7 RT-5 RS-3 RM-5 RS-3 RS-3 RS-3 RT-4 RT-4 RT-4 RT-4 RT-4 RT-4 RT-4 RT-5 RT-1 RT-1 RT-1 RT-1 RT-1 RT-1 RT-1 RT-1 | 20 ENGLEWOOD 20 WASHINGTON PARK 20 ENGLEWOOD 20 ENGLEWOOD 20 ENGLEWOOD 20 WOODLAWN 20 ENGLEWOOD 20 WOODLAWN 20 ENGLEWOOD 20 WOODLAWN 20 NEW CITY 20 NEW CITY 20 WOODLAWN 20 ENGLEWOOD 20 WASHINGTON PARK | Partially Verified Partially Verified Verified Verified Unverified Unverified Unverified Verified Unverified Unverifi | 9/20/1976 - 5/28/2004 - 6/16/2004 - 3/31/1978 - 1/14/2002 |
| 20-21-120-008-0000 20-21-122-019-0000 20-21-124-019-0000 20-21-114-041-0000 20-21-114-041-0000 20-21-113-002-0000 20-15-401-011-0000 20-15-401-011-0000 20-16-317-030-0000 20-18-308-07-0000 20-08-417-032-0000 20-08-417-032-0000 20-08-417-032-0000 20-23-20-011-0000 20-23-106-029-0000 20-23-106-029-0000 20-23-104-0000 20-23-104-0000 20-23-104-0000 20-23-104-0000 20-18-117-030-0000 20-18-117-030-0000 20-18-117-030-0000 20-18-117-030-0000 20-15-117-030-0000 20-15-117-030-0000 20-15-117-030-0000 20-15-117-030-0000 20-15-117-030-0000 20-15-117-030-0000 20-15-117-030-0000 20-15-117-030-0000 20-15-117-030-0000 20-15-117-030-0000 20-15-117-030-0000 20-15-117-030-0000 20-15-117-030-0000 20-15-117-030-0000 20-15-117-030-0000 20-15-112-030-0000 20-15-112-030-0000 20-15-112-030-0000 20-15-112-030-0000 20-15-112-030-0000 20-15-112-030-0000 20-15-112-030-0000 20-15-112-030-0000 20-15-112-030-0000 20-15-112-030-0000 20-15-112-030-0000 20-15-112-030-0000 20-15-112-030-0000 20-15-112-030-0000 20-15-112-030-0000 20-15-112-030-0000 20-15-112-030-0000 20-15-112-030-0000 20-15-112-030-0000 20-15-112-030-0000 20-15-112-030-0000 20-15-112-030-0000 20-15-112-030-0000 20-15-112-030-0000 20-15-112-030-0000 20-15-112-030-0000 20-15-112-030-0000 20-15-112-030-0000 20-15-112-030-0000 | 6558 S STEWART AVE 6066 S STATE ST 420 W 65TH ST 6359 S NORMAL BLVD 6520 S CHAMPLAIN AVE 6035 D R MARTIN LUTHER KING JR DR 6104 S STEWART AVE 6138 S INGLESIDE AVE 5322 S CARPENTER ST 5231 S CARPENTER ST 5231 S CARPENTER ST 6608 S HOODES AVE 5408 S LOOMIS BLVD 1433 E 65TH PL 6431 S ELLIS AVE 64419 S MARYLAND AVE 6349 S GREENWOOD AVE 6349 S GREENWOOD AVE 1134 E 63RD ST 1307 W 51ST ST 5751 S PRAIRIE AVE 5729 S LA SALLE ST 5801 S PRINCETON AVE 5529 S STEWART AVE 6138 S PRINCETON AVE 5529 S STEWART AVE 6138 S PRINCETON AVE 5529 S STEWART AVE 6125 S INDIANA AVE 6125 S INDIANA AVE 6125 S INDIANA AVE 5215 S CALUMET AVE 5812 S STATE ST 5612 S STATE ST | Owned by City | | RT-4 C1-2 RT-4 RT-4 RT-4 RT-5 RS-3 RM-5 RS-3 RS-3 RT-4 RM-5 RT-4 RM-5 RT-4 RT-4 RT-4 RT-4 RT-4 RT-4 RT-4 RT-4 | 20 ENGLEWOOD 20 WASHINGTON PARK 20 ENGLEWOOD 20 ENGLEWOOD 20 ENGLEWOOD 20 WOODLAWN 20 ENGLEWOOD 20 WOODLAWN 20 ENGLEWOOD 20 WOODLAWN 20 NEW CITY 20 WOODLAWN 20 ENGLEWOOD 20 WASHINGTON PARK | Partially Verified Partially Verified Verified Verified Inverified Unverified Unverified Verified Verified Verified Verified Verified Verified Verified Verified Unverified | 9/20/1976 - 5/28/2004 - 6/16/2004 - 3/31/1978 - 1/14/2002 |
| 20-21-120-008-0000 20-21-122-019-0000 20-21-124-019-0000 20-21-114-041-0000 20-21-114-041-0000 20-21-13-002-0000 20-15-401-011-0000 20-16-317-030-0000 20-16-317-030-0000 20-18-319-03000 20-08-417-032-0000 20-08-411-016-0000 20-22-226-018-0000 20-23-106-029-0000 20-23-106-029-0000 20-23-106-029-0000 20-23-106-039-0000 20-23-114-038-0000 20-23-106-039-0000 20-15-113-018-0000 20-16-213-011-0000 20-16-213-012-0000 20-16-213-012-0000 20-15-131-018-0000 20-15-131-018-0000 20-15-131-018-0000 20-15-131-018-0000 20-15-131-018-0000 20-15-131-018-0000 20-15-131-018-0000 20-15-131-018-0000 20-15-131-018-0000 20-15-131-018-0000 20-15-131-018-0000 20-15-131-018-0000 20-15-131-018-0000 20-15-131-018-0000 20-15-131-018-0000 20-15-131-018-0000 20-15-132-018-0000 20-15-132-018-0000 20-15-122-018-0000 20-15-123-018-0000 20-15-124-003-0000 20-15-124-003-0000 20-15-120-20000 20-15-120-200000 20-15-120-200000 20-15-120-200000 | 6558 S STEWART AVE 6066 S STATE ST 420 W 65TH ST 6359 S NORMAL BLVD 6520 S CHAMPLAIN AVE 6035 S DR MARTIN LUTHER KING JR DR 6104 S STEWART AVE 6158 S INGLESIDE AVE 5322 S CARPENTER ST 5231 S CARPENTER ST 6608 S R HODES AVE 5408 S LOOMIS BLVD 1433 E 65TH PL 6431 S ELIIS AVE 6419 S MARYLAND AVE 6349 S GREENWOOD AVE 6556 S INGLESIDE AVE 5310 S GREENWOOD AVE 6310 S S STATE ST 5755 S STATE ST 5755 S PARIBLE AVE 5729 S LA SALLE ST 5801 S PRINCETON AVE 5820 S STOWNAN AVE 6125 S INDIANA AVE 6217 S INDIANA AVE 6217 S INDIANA AVE 6217 S INDIANA AVE 5828 S CALUMET AVE 5842 S STATE ST 6249 S RHODES AVE 5533 S HALSTED ST | Owned by City | | RT-4 C1-2 RT-4 RT-4 RT-4 RT-4 RT-5 RS-3 RS-3 RS-3 RS-3 RT-4 RT-4 RT-4 RT-4 RT-4 RT-4 RT-2 PD 723 PD 723 PD 723 RS-3 RS-3 RS-3 RS-3 RS-3 RS-3 RS-3 RS- | 20 ENGLEWOOD 20 WASHINGTON PARK 20 ENGLEWOOD 20 ENGLEWOOD 20 ENGLEWOOD 20 WOODLAWN 20 WOODLAWN 20 ENGLEWOOD 20 WOODLAWN 20 NEW CITY 20 NEW CITY 20 WOODLAWN 20 NEW CITY 20 WOODLAWN 20 ENGLEWOOD 20 WASHINGTON PARK | Partially Verified Partially Verified Verified Verified Unverified Unverified Verified Verified Verified Verified Verified Verified Verified Verified Verified Unverified Unveri | 9/20/1976 - 5/28/2004 - 6/16/2004 - 3/31/1978 - 1/14/2002 |
| 20-21-120-008-0000 20-21-122-013-0000 20-21-122-013-0000 20-21-114-041-0000 20-21-114-041-0000 20-21-114-041-0000 20-15-401-011-0000 20-16-317-030-0000 20-18-401-011-0000 20-08-417-032-0000 20-08-417-032-0000 20-08-419-032-0000 20-23-106-029-0000 20-23-106-029-0000 20-23-106-029-0000 20-23-106-029-0000 20-23-106-029-0000 20-23-106-029-0000 20-23-106-029-0000 20-23-106-029-0000 20-15-113-018-0000 20-16-113-018-0000 20-16-113-018-0000 20-16-113-018-0000 20-16-113-018-0000 20-16-113-018-0000 20-16-113-018-0000 20-16-113-018-0000 20-16-113-018-0000 20-16-113-018-0000 20-16-113-018-0000 20-16-113-018-0000 20-16-113-018-0000 20-16-113-018-0000 20-16-113-018-0000 20-16-113-018-0000 20-16-113-018-0000 20-16-113-018-0000 20-16-113-018-0000 20-16-113-018-0000 20-16-113-018-0000 20-16-113-018-0000 20-16-113-018-0000 20-16-113-018-0000 20-16-113-018-0000 20-16-113-018-0000 20-16-113-018-0000 20-16-113-018-0000 | 6558 S STEWART AVE 6066 S STATE ST 420 W 65TH ST 6359 S NORMAL BLVD 6520 S CHAMPLAIN AVE 6035 S DR MARTIN LUTHER KING JR DR 6104 S STEWART AVE 6158 S INGLESIDE AVE 5322 S CARPENTER ST 5231 S CARPENTER ST 5231 S CARPENTER ST 6608 S RHODES AVE 5408 S LOOMIS BLVD 1433 E 65TH PL 6431 S ELILS AVE 6419 S MARYLAND AVE 6349 S GREENWOOD AVE 6536 S INGLESIDE AVE 6310 S GREENWOOD AVE 134 E 63RD ST 1307 W 513T ST 5755 S STATE ST 5755 S STATE ST 5755 S STATE ST 5751 S PRAIRIE AVE 529 S STEWART AVE 6318 S PRINCETON AVE 529 S STEWART AVE 6318 S PRINCETON AVE 530 S INDIANA AVE 6217 S INDIANA AVE 6227 S INDIANA AVE 5282 S CALUMET AVE 5842 S STATE ST 6249 S RHODES AVE 5333 S HALSTO ST 5035 S ASHLAND AVE | Owned by City | | RT-4 C1-2 RT-4 RT-4 RT-4 RT-5 RS-3 RM-5 RS-3 RS-3 RT-4 RT-4 RT-4 RT-4 RT-4 RT-4 RT-2 B1-2 B1-2 B3-2 B3-3 RS-3 RS-3 RS-3 RS-3 RS-3 RS-3 RS-3 R | 20 ENGLEWOOD 20 WASHINGTON PARK 20 ENGLEWOOD 20 ENGLEWOOD 20 ENGLEWOOD 20 WOODLAWN 20 ENGLEWOOD 20 WOODLAWN 20 ENGLEWOOD 20 WOODLAWN 20 NEW CITY 20 NEW CITY 20 WOODLAWN 20 WASHINGTON PARK 20 | Partially Verified Partially Verified Verified Verified Inverified Unverified Unverified Unverified Verified Verified Verified Verified Verified Verified Verified Verified Unverified | 9/20/1976 - 5/28/2004 - 6/16/2004 - 3/31/1978 - 1/14/2002 |
| 20-21-120-008-0000 20-21-120-018-0000 20-21-121-019-0000 20-21-114-041-0000 20-21-114-041-0000 20-21-13-002-0000 20-15-401-011-0000 20-16-317-030-0000 20-16-317-030-0000 20-08-417-032-0000 20-08-411-016-0000 20-22-226-018-0000 20-08-319-021-0000 20-23-106-029-0000 20-23-106-029-0000 20-23-108-0000 20-23-108-0000 20-23-108-0000 20-23-108-0000 20-23-108-0000 20-23-108-0000 20-23-108-0000 20-23-108-0000 20-18-117-031-0000 20-18-117-031-0000 20-18-117-031-0000 20-18-131-031-0000 20-18-131-031-0000 20-18-131-031-0000 20-18-131-031-0000 20-18-131-031-0000 20-18-131-031-0000 20-18-131-031-0000 20-18-131-031-0000 20-18-131-031-0000 20-18-131-031-0000 20-18-131-031-0000 20-18-131-031-0000 20-18-131-031-0000 20-18-131-031-0000 20-18-131-031-0000 20-18-131-031-0000 20-18-131-031-0000 20-18-131-031-0000 20-18-131-031-0000 20-18-141-030000 20-18-141-030000 20-18-141-030000 20-18-141-030000 20-18-141-030000 20-18-141-030000 20-18-141-030000 20-18-141-030000 20-18-141-030000 20-18-141-030000 20-18-141-030000 20-18-141-030000 | 6558 S STEWART AVE 6066 S STATE ST 420 W 65TH ST 6359 S NORMAL BLVD 6520 S CHAMPLAIN AVE 6035 D R MARTIN LUTHER KING JR DR 6104 S STEWART AVE 6138 S INGLESIDE AVE 5322 S CARPENTER ST 5231 S CARPENTER ST 5231 S CARPENTER ST 6608 S RHODES AVE 5408 S LOOMIS BLVD 1433 E 65TH PL 6431 S ELLIS AVE 64419 S MARYLAND AVE 6349 S GREENWOOD AVE 6349 S GREENWOOD AVE 1134 E 63RD ST 1307 W 51ST ST 5751 S PRAIRIE AVE 5751 S PRAIRIE AVE 5729 S LA SALLE ST 5801 S PRINCETON AVE 5529 S STEWART AVE 6138 S PRINCETON AVE 5529 S STEWART AVE 6125 S INDIANA AVE 6125 S INDIANA AVE 6217 S INDIANA AVE 5815 S CALUMET AVE 5842 S CALUMET AVE 5832 S RHODES AVE 5533 S HALSTED ST 5635 S A SALLET ST 66249 S RHODES AVE 5533 S HALSTED ST 5635 S A SHALSTED ST | Owned by City | | RT-4 C1-2 RT-4 RT-4 RT-4 RT-5 RS-3 RM-5 RS-3 RS-3 RT-4 RM-5 RT-4 RM-5 RT-4 RT-4 RT-4 RT-4 RT-4 RT-4 RT-4 RT-5 RS-3 RS-3 RS-3 RS-3 RS-3 RS-3 RS-3 RS-3 | 20 ENGLEWOOD 20 WASHINGTON PARK 20 ENGLEWOOD 20 ENGLEWOOD 20 ENGLEWOOD 20 WOODLAWN 20 ENGLEWOOD 20 WOODLAWN 20 ENGLEWOOD 20 WOODLAWN 20 ENGLEWOOD 20 WOODLAWN 20 ENGLEWOOD 20 WASHINGTON PARK 20 WASHINGTON | Partially Verified Partially Verified Verified Verified Inverified Unverified Unverified Verified Verified Verified Verified Verified Verified Verified Verified Unverified | 9/20/1976 - 5/28/2004 - 6/16/2004 - 3/31/1978 - 1/14/2002 |
| 20-21-120-008-0000 20-21-122-013-0000 20-21-122-013-0000 20-21-114-041-0000 20-21-114-041-0000 20-21-114-041-0000 20-15-401-011-0000 20-16-317-030-0000 20-18-401-011-0000 20-08-417-032-0000 20-08-417-032-0000 20-08-419-032-0000 20-23-106-029-0000 20-23-106-029-0000 20-23-106-029-0000 20-23-106-029-0000 20-23-106-029-0000 20-23-106-029-0000 20-23-106-029-0000 20-23-106-029-0000 20-15-113-018-0000 20-16-113-018-0000 20-16-113-018-0000 20-16-113-018-0000 20-16-113-018-0000 20-16-113-018-0000 20-16-113-018-0000 20-16-113-018-0000 20-16-113-018-0000 20-16-113-018-0000 20-16-113-018-0000 20-16-113-018-0000 20-16-113-018-0000 20-16-113-018-0000 20-16-113-018-0000 20-16-113-018-0000 20-16-113-018-0000 20-16-113-018-0000 20-16-113-018-0000 20-16-113-018-0000 20-16-113-018-0000 20-16-113-018-0000 20-16-113-018-0000 20-16-113-018-0000 20-16-113-018-0000 20-16-113-018-0000 20-16-113-018-0000 20-16-113-018-0000 | 6558 S STEWART AVE 6066 S STATE ST 420 W 65TH ST 6359 S NORMAL BLVD 6520 S CHAMPLAIN AVE 6035 S DR MARTIN LUTHER KING JR DR 6104 S STEWART AVE 6158 S INGLESIDE AVE 5322 S CARPENTER ST 5231 S CARPENTER ST 5231 S CARPENTER ST 6608 S RHODES AVE 5408 S LOOMIS BLVD 1433 E 65TH PL 6431 S ELILS AVE 6419 S MARYLAND AVE 6349 S GREENWOOD AVE 6536 S INGLESIDE AVE 6310 S GREENWOOD AVE 134 E 63RD ST 1307 W 513T ST 5755 S STATE ST 5755 S STATE ST 5755 S STATE ST 5751 S PRAIRIE AVE 529 S STEWART AVE 6318 S PRINCETON AVE 529 S STEWART AVE 6318 S PRINCETON AVE 530 S INDIANA AVE 6217 S INDIANA AVE 6227 S INDIANA AVE 5282 S CALUMET AVE 5842 S STATE ST 6249 S RHODES AVE 5333 S HALSTO ST 5035 S ASHLAND AVE | Owned by City | | RT-4 C1-2 RT-4 RT-4 RT-4 RT-5 RS-3 RM-5 RS-3 RS-3 RT-4 RT-4 RT-4 RT-4 RT-4 RT-4 RT-2 B1-2 B1-2 B3-2 B3-3 RS-3 RS-3 RS-3 RS-3 RS-3 RS-3 RS-3 R | 20 ENGLEWOOD 20 WASHINGTON PARK 20 ENGLEWOOD 20 ENGLEWOOD 20 ENGLEWOOD 20 WOODLAWN 20 ENGLEWOOD 20 WOODLAWN 20 ENGLEWOOD 20 WOODLAWN 20 NEW CITY 20 NEW CITY 20 WOODLAWN 20 WASHINGTON PARK 20 | Partially Verified Partially Verified Verified Verified Inverified Unverified Unverified Unverified Verified Verified Verified Verified Verified Verified Verified Verified Unverified | 9/20/1976 - 5/28/2004 - 6/16/2004 - 3/31/1978 - 1/14/2002 |
| 20-21-120-008-0000 20-21-122-019-0000 20-21-124-019-0000 20-21-114-041-0000 20-21-114-041-0000 20-21-13-002-0000 20-15-401-011-0000 20-16-317-030-0000 20-18-319-03000 20-08-417-032-0000 20-08-417-032-0000 20-08-124-032-0000 20-08-125-032-0000 20-23-106-0000 20-23-106-002-0000 20-23-106-002-0000 20-23-106-002-0000 20-23-106-002-0000 20-23-106-002-0000 20-23-106-002-0000 20-23-106-039-0000 20-15-113-018-0000 20-16-213-012-0000 20-16-213-012-0000 20-16-213-012-0000 20-16-213-012-0000 20-16-213-012-0000 20-16-213-012-0000 20-16-213-012-0000 20-16-213-012-0000 20-16-121-012-0000 20-16-121-012-0000 20-16-121-012-0000 20-16-123-016-0000 20-15-131-016-0000 20-16-212-013-0000 20-16-212-013-0000 20-16-212-013-0000 20-16-210-010-0000 20-16-210-010-0000 20-16-210-010-0000 20-16-210-010-0000 20-16-210-010-0000 20-16-210-010-0000 20-16-210-010-0000 20-16-210-010-0000 20-16-210-010-0000 20-08-125-017-0000 20-08-125-017-0000 20-08-125-017-0000 20-08-125-017-0000 20-08-125-017-0000 20-08-125-017-0000 | 6558 S STEWART AVE 6066 S STATE ST 420 W 65TH ST 6359 S NORMAL BLVD 6520 S CHAMPLAIN AVE 6035 S DR MARTIN LUTHER KING JR DR 6104 S STEWART AVE 6158 S INGLESIDE AVE 5322 S CARPENTER ST 5231 S CARPENTER ST 6608 S RHODES AVE 5408 S LOOMIS BLVD 1433 E 65TH PL 6431 S ELILS AVE 6419 S MARYLAND AVE 6349 S GREENWOOD AVE 6536 S INGLESIDE AVE 5310 S GREENWOOD AVE 6310 S S STATE ST 5755 S STATE ST 5755 S STATE ST 5751 S PRAIRIE AVE 5729 S LA SALLE ST 5801 S PRINCETON AVE 5820 S CALUMET AVE 5828 S CALUMET AVE 5828 S CALUMET AVE 5824 S STATE ST 6249 S RHODES AVE 5833 S HALSTED ST 5035 S ASHLAND AVE 5041 S JUSTINE ST 1520 W 515T ST | Owned by City | | RT-4 C1-2 RT-4 RT-4 RT-4 RT-4 RT-5 RS-3 RS-3 RS-3 RS-3 RT-4 RT-4 RT-4 RT-4 RT-4 RT-2 B1-2 B3-2 B3-2 B3-3 RS-3 RS-3 RS-3 RS-3 RS-3 RS-3 RS-3 R | 20 ENGLEWOOD 20 WASHINGTON PARK 20 ENGLEWOOD 20 ENGLEWOOD 20 ENGLEWOOD 20 WOODLAWN 20 WOODLAWN 20 ENGLEWOOD 20 WOODLAWN 20 NEW CITY 20 NEW CITY 20 WOODLAWN 20 OODLAWN 20 WOODLAWN 20 ENGLEWOOD 20 ENGLEWOOD 20 ENGLEWOOD 20 ENGLEWOOD 20 ENGLEWOOD 20 ENGLEWOOD 20 WASHINGTON PARK 20 WOODLAWN 20 ENGLEWOOD 20 NEW CITY 20 NEW CITY 20 NEW CITY | Partially Verified Partially Verified Verified Verified Unverified Unverified Unverified Verified Verified Verified Verified Verified Verified Verified Unverified | 9/20/1976 - 5/28/2004 - 6/16/2004 - 3/31/1978 - 1/14/2002 |
| 20-21-120-008-0000 20-21-122-013-0000 20-12-122-013-0000 20-12-114-041-0000 20-21-114-041-0000 20-12-114-041-0000 20-13-401-011-0000 20-16-317-030-0000 20-18-401-011-0000 20-08-417-032-0000 20-08-417-032-0000 20-08-319-021-0000 20-23-220-011-0000 20-23-106-029-0000 20-23-106-029-0000 20-23-106-029-0000 20-23-106-029-0000 20-23-106-029-0000 20-23-106-029-0000 20-15-113-018-0000 20-16-117-011-0000 20-16-1217-011-0000 20-16-1217-011-0000 20-16-1217-011-0000 20-16-13-113-018-0000 20-15-13-115-016-0000 20-15-131-018-0000 20-15-131-018-0000 20-15-131-018-0000 20-15-131-018-0000 20-15-131-018-0000 20-15-131-018-0000 20-15-131-018-0000 20-15-131-018-0000 20-16-1217-011-0000 20-16-1217-011-0000 20-16-1217-011-0000 20-16-1218-011-0000 20-15-134-018-0000 20-15-134-018-0000 20-15-149-027-0000 20-16-149-027-0000 20-08-125-017-0000 20-08-125-017-0000 20-08-125-017-0000 20-08-125-017-0000 | 6558 S STEWART AVE 6066 S STATE ST 420 W 65TH ST 6359 S NORMAL BLVD 6520 S CHAMPLAIN AVE 6035 S DR MARTIN LUTHER KING JR DR 6104 S STEWART AVE 6158 S INGLESIDE AVE 5322 S CARPENTER ST 5231 S CARPENTER ST 5231 S CARPENTER ST 6608 S RHODES AVE 5408 S LOOMIS BLVD 1433 E 65TH PL 6431 S ELLIS AVE 6419 S MARYLAND AVE 6349 S GREENWOOD AVE 6349 S GREENWOOD AVE 6341 S GREENWOOD AVE 1134 E 63RD ST 1307 W 515T ST 5755 S STATE ST 5755 S STATE ST 5751 S PRAIRIE AVE 529 S S TEWART AVE 6138 S PRINCETON AVE 529 S STEWART AVE 6138 S PRINCETON AVE 529 S STEWART AVE 6125 S INDIANA AVE 6127 S INDIANA AVE 6217 S INDIANA AVE 5828 S CALUMET AVE 5828 S CALUMET AVE 5828 S CALUMET AVE 5829 S RHODES AVE 5335 S HALSTED ST 5035 S ASHLAND AVE 5041 S JUSTINE ST 5053 S ASHLAND AVE 5041 S JUSTINE ST 1520 W 51ST ST 1428 W 50TH ST | Owned by City | | RT-4 C1-2 RT-4 RT-4 RT-4 RT-4 RT-5 RS-3 RM-5 RS-3 RT-4 RT-4 RT-4 RT-4 RT-4 RT-4 RT-2 B1-2 B1-2 B3-2 B1-2 B3-3 RS-3 RS-3 RS-3 RS-3 RS-3 RS-3 RS-3 R | 20 ENGLEWOOD 20 WASHINGTON PARK 20 ENGLEWOOD 20 ENGLEWOOD 20 ENGLEWOOD 20 WOODLAWN 20 ENGLEWOOD 20 WOODLAWN 20 ENGLEWOOD 20 WOODLAWN 20 ENGLEWOOD 20 WOODLAWN 20 WASHINGTON PARK 20 | Partially Verified Partially Verified Verified Verified Unverified Unverified Unverified Verified Unverified | 9/20/1976 - 5/28/2004 - 6/16/2004 - 3/31/1978 - 1/14/2002 |

| 20-08-307-006-0000 | 1209 W 51ST ST | Owned by City - | B3-2 | 20 NEW CITY | Unverified | - |
|---------------------------------------------------------------------------------------------------------------------------------------------------------------------------------------------------------------------------------------|----------------------------------------------------------------------------------------------------------------------------------------------------------------------------------------------------------------------------|-----------------------------------------------------------------------------------------------------------------------------------------------------------------------------------------------------------------------------------------------|--------------------------------------------------------------------------------------|--------------------------------------------------------------------------------------------------------------------------------------------------------------------------------|------------------------------------------------------------------------------------------------------------------------------------------------|--------------|
| 20-08-131-039-0000 | 1218 W 51ST ST | Owned by City - | B3-2 | 20 NEW CITY | Unverified | - |
| 20-08-417-010-0000 | 5321 S ABERDEEN ST | Owned by City - | RS-3 | 20 NEW CITY | Unverified | - |
| 20-15-310-024-0000 20-08-115-001-0000 | 6030 S CALUMET AVE 4801 S ELIZABETH ST | Owned by City - | RM-5 RS-3 | 20 WASHINGTON PARK 20 NEW CITY | Unverified Unverified | - |
| 20-08-115-042-0000 | 4842 S RACINE AVE | Owned by City - Owned by City - | RS-3 | 20 NEW CITY | Unverified | - |
| 20-08-113-042-0000 | 5410 S LOOMIS BLVD | Owned by City - Owned by City - | RT-4 | 20 NEW CITY | Unverified | |
| 20-08-420-010-0000 | 831 W 53RD ST | Owned by City - | RS-3 | 20 NEW CITY | Unverified | _ |
| 20-08-127-039-0000 | 1420 W 51ST ST | Owned by City - | B3-2 | 20 NEW CITY | Unverified | _ |
| 20-08-210-002-0000 | 1058 W 50TH ST | Owned by City - | M1-2 | 20 NEW CITY | Unverified | - |
| 20-08-214-015-0000 | 5039 S RACINE AVE | Owned by City - | RS-3 | 20 NEW CITY | Unverified | |
| 20-08-128-006-0000 | 5015 S LOOMIS BLVD | Owned by City - | RS-3 | 20 NEW CITY | Unverified | |
| 20-08-128-008-0000 | 5019 S LOOMIS BLVD | Owned by City - | RS-3 | 20 NEW CITY | Unverified | - |
| 20-08-426-034-0000 | 1000 W GARFIELD BLVD | Owned by City - | RS-3 | 20 NEW CITY | Unverified | - |
| 20-08-428-014-0000 | 927 W 54TH ST | Owned by City - | RS-3 | 20 NEW CITY | Unverified | - |
| 20-15-107-001-0000 | 5601 S STATE ST | Owned by City - | B1-2 | 20 WASHINGTON PARK | Unverified | |
| 20-08-401-027-0000 | 5106 S ABERDEEN ST | Owned by City - | B3-2 | 20 NEW CITY | Unverified | - |
| 20-08-217-041-0000 | 1014 W 51ST ST | Owned by City - | B3-2 | 20 NEW CITY | Unverified | - |
| 20-08-402-041-0000 | 5148 S CARPENTER ST | Owned by City - | RS-3 B3-2 | 20 NEW CITY | Unverified | - |
| 20-08-128-037-0000 20-09-316-020-0000 | 1358 W 51ST ST 5349 S HALSTED ST | Owned by City - Owned by City - | C1-2 | 20 NEW CITY 20 NEW CITY | Unverified Unverified | - |
| 20-15-302-003-0000 | 5921 S MICHIGAN AVE | Owned by City - | RM-5 | 20 WASHINGTON PARK | Unverified | |
| 20-08-129-027-0000 | 5018 S THROOP ST | Owned by City - | RS-3 | 20 NEW CITY | Unverified | _ |
| 20-15-304-023-0000 | 5908 S CALUMET AVE | Owned by City - | RM-5 | 20 WASHINGTON PARK | Unverified | _ |
| 20-15-307-002-0000 | 6009 S WABASH AVE | Owned by City - | RT-4 | 20 WASHINGTON PARK | Unverified | |
| 20-09-300-016-0000 | 5141 S HALSTED ST | Owned by City - | C1-2 | 20 NEW CITY | Unverified | |
| 20-22-203-001-0000 | 533 E 63RD ST | Owned by City - | B3-3 | 20 WOODLAWN | Unverified | - |
| 20-22-206-028-0000 | 6336 S EVANS AVE | Owned by City - | RT-4 | 20 WOODLAWN | Unverified | - |
| 20-22-213-006-0000 | 6419 S CHAMPLAIN AVE | Owned by City - | RT-4 | 20 WOODLAWN | Unverified | |
| 20-22-213-008-0000 | 6423 S CHAMPLAIN AVE | Owned by City - | RT-4 | 20 WOODLAWN | Unverified | - |
| 20-22-219-023-0000 | 6557 S RHODES AVE | Owned by City - | RT-4 | 20 WOODLAWN | Unverified | - |
| 20-22-222-024-0000 | 6502 S EVANS AVE | Owned by City - | RT-4 | 20 WOODLAWN | Unverified | - |
| 20-22-205-005-0000 | 651 E 63RD ST 512 E 63RD ST | Owned by City - | B3-3 B3-3 | 20 WOODLAWN 20 WOODLAWN | Unverified Unverified | - |
| 20-15-418-033-0000 20-14-311-034-0000 | 1120 E 62ND ST | Owned by City - | RM-5 | 20 WOODLAWN 20 WOODLAWN | Unverified | - |
| 20-14-311-034-0000 | 1419 E 62ND PL | Owned by City - Owned by City Y | B3-3 | 20 WOODLAWN | Unverified | |
| 20-15-312-034-0000 | 6156 S WABASH AVE | Owned by City - | M1-2 | 20 WASHINGTON PARK | Unverified | |
| 20-22-229-041-0000 | 650 E 67TH ST | Owned by City - | B3-2 | 20 WOODLAWN | Unverified | _ |
| 20-16-302-033-0000 | 5932 S STEWART AVE | Owned by City - | RS-3 | 20 ENGLEWOOD | Unverified | - |
| 20-16-303-001-0000 | 525 W 59TH ST | Owned by City - | B3-1 | 20 ENGLEWOOD | Unverified | |
| 20-16-311-003-0000 | 541 W 60TH ST | Owned by City - | RS-3 | 20 ENGLEWOOD | Unverified | |
| 20-22-220-007-0000 | 6523 S ST LAWRENCE AVE | Owned by City - | RT-4 | 20 WOODLAWN | Unverified | |
| 20-21-114-016-0000 | 6447 S EGGLESTON AVE | Owned by City - | RT-4 | 20 ENGLEWOOD | Unverified | - |
| 20-21-113-037-0000 | 453 W 64TH ST | Owned by City - | RT-4 | 20 ENGLEWOOD | Unverified | - |
| 20-21-105-012-0000 | 6339 S PARNELL AVE | Owned by City - | RT-4 | 20 ENGLEWOOD | Unverified | - |
| 20-21-105-029-0000 | 6326 S NORMAL BLVD | Owned by City - | RT-4 | 20 ENGLEWOOD | Unverified | |
| 20-16-317-035-0000 | 6122 S STEWART AVE | Owned by City - | RS-3 | 20 ENGLEWOOD | Unverified | - |
| 20-15-304-016-0000 | 5957 S PRAIRIE AVE | Owned by City - | RM-5 | 20 WASHINGTON PARK | Verified | 12/4/2000 - |
| 20-16-101-077-0000 | 717 W GARFIELD BLVD | Owned by City - | RT-4 | 20 ENGLEWOOD | Verified | 3/10/1986 - |
| 20-08-430-014-0000 | 5438 S HALSTED ST 1429 E 65TH PL | Owned by City - Owned by City - | B3-2 RM-5 | 20 NEW CITY 20 WOODLAWN | Verified Partially Verified | 11/18/2004 - |
| 20-23-220-009-0000 20-23-103-018-0000 | 6441 S MARYLAND AVE | Owned by City - Owned by City - | RT-4 | 20 WOODLAWN 20 WOODLAWN | Partially Verified | |
| 20-23-103-018-0000 | 6413 S MARYLAND AVE | Owned by City - | RT-4 | 20 WOODLAWN | Partially Verified | |
| 20-23-105-053-0000 | 6364 S ELLIS AVE | Owned by City - | RT-4 | 20 WOODLAWN | Partially Verified | |
| 20-23-104-016-0000 | 6359 S DREXEL AVE | Owned by City - | RT-4 | 20 WOODLAWN | Partially Verified | _ |
| 20-23-101-020-0000 | 845 E 64TH ST | Owned by City - | RT-4 | 20 WOODLAWN | Partially Verified | _ |
| 20-23-100-014-0000 | 6340 S MARYLAND AVE | Owned by City - | RM-5 | 20 WOODLAWN | Partially Verified | _ |
| 20-23-101-003-0000 | 6301 S MARYLAND AVE | Owned by City - | B3-3 | 20 WOODLAWN | Partially Verified | |
| 20-16-314-010-0000 | 425 W 60TH PL | Owned by City - | RS-3 | 20 ENGLEWOOD | Partially Verified | |
| 20-16-304-021-0000 | 5953 S PARNELL AVE | Owned by City - | RS-3 | 20 ENGLEWOOD | Partially Verified | - |
| 20-08-305-003-0000 | 1317 W 51ST ST | Owned by City - | B3-2 | 20 NEW CITY | Verified | 10/15/1996 - |
| 20-21-122-010-0000 | 414 W 66TH ST | Owned by City - | RT-4 | 20 ENGLEWOOD | Partially Verified | - |
| 20-21-112-033-0000 | 6442 S NORMAL BLVD | Owned by City - | RT-4 | 20 ENGLEWOOD | Partially Verified | - |
| 20-16-323-017-0000 | 6210 S STEWART AVE | Owned by City - | RS-3 | 20 ENGLEWOOD | Partially Verified | - |
| 20-17-423-059-0000 20-09-309-008-0000 | 805 W 63RD ST 5219 S EMERALD AVE | Owned by City - | C1-2 RS-3 | 20 ENGLEWOOD 20 NEW CITY | Partially Verified Verified | 3/31/1998 - |
| 20-16-317-031-0000 | 6110 S STEWART AVE | Owned by City - Owned by City - | RS-3 | 20 NEW CITY 20 ENGLEWOOD | Partially Verified | 3/31/1998 - |
| 20-16-313-025-0000 | 534 W 61ST ST | Owned by City - | RS-3 | 20 ENGLEWOOD 20 ENGLEWOOD | Partially Verified | |
| 20-22-104-032-0000 | 6642 S WABASH AVE | Owned by City - | RS-3 | 20 GREATER GRAND CROSSING | Verified | 12/11/1999 - |
| 20-08-403-012-0000 | 5117 S CARPENTER ST | Owned by City - | RS-3 | 20 NEW CITY | Verified | 10/19/2004 - |
| 20-16-212-014-0000 | 5710 S LA SALLE ST | Owned by City - | RS-3 | 20 ENGLEWOOD | Verified | 4/23/1987 - |
| 20-08-213-038-0000 | 4942 S HALSTED ST | Owned by City - | M2-2 | 20 NEW CITY | Verified | 12/28/1997 - |
| 20-23-218-008-0000 | 1428 E 65TH PL | Owned by City - | RM-5 | 20 WOODLAWN | Unverified | - |
| 20-23-110-032-0000 | 6442 S MINERVA AVE | Owned by City - | RT-4 | 20 WOODLAWN | Unverified | |
| 20-23-105-001-0000 | 935 E 63RD ST | Owned by City - | PD 723 | 20 WOODLAWN | Unverified | - |
| 20-14-317-031-0000 | 1100 E 63RD ST | Owned by City - | PD 723 | 20 WOODLAWN | Unverified | - |
| 20-14-317-011-0000 | 6243 S GREENWOOD AVE | Owned by City - | RM-5 | 20 WOODLAWN | Unverified | - |
| 20-15-113-029-0000 | 5732 S WABASH AVE | Owned by City - | RT-4 | 20 WASHINGTON PARK | Unverified Unverified | - |
| 20-15-115-030-0000 20-15-118-005-0000 | 5744 S INDIANA AVE 5721 S CALUMET AVE | Owned by City - Owned by City - | RM-5 RM-5 | 20 WASHINGTON PARK 20 WASHINGTON PARK | Unverified | |
| 20-15-403-026-0000 | 6034 S RHODES AVE | Owned by City - | RM-5 | 20 WOODLAWN | Unverified | _ |
| 20-15-404-008-0000 | 6021 S RHODES AVE | Owned by City - | RM-5 | 20 WOODLAWN | Unverified | - |
| 20-16-402-025-0000 | 318 W 60TH ST | Owned by City - | RS-3 | 20 ENGLEWOOD | Unverified | |
| 20-16-405-016-0000 | 5931 S LA SALLE ST | Owned by City - | RS-3 | 20 ENGLEWOOD | Unverified | - |
| 20-16-407-019-0000 | 328 W 60TH PL | Owned by City - | RS-3 | 20 ENGLEWOOD | Unverified | - |
| 20-15-416-026-0000 | 6246 S VERNON AVE | Owned by City - | B3-3 | 20 WOODLAWN | Unverified | - |
| 20-16-112-028-0000 | 5724 S EMERALD AVE | Owned by City - | RS-3 | 20 ENGLEWOOD | Unverified | - |
| 20-16-114-011-0000 | | Owned by City - | RS-3 | 20 ENGLEWOOD | Verified | 12/7/1995 - |
| | 5725 S UNION AVE | | | 20 NEW CITY | Verified | 5/23/1957 - |
| 20-08-101-055-0000 | 5725 S UNION AVE 1511 W 47TH ST | Owned by City - | B3-2 | 20 NEW CITY | | |
| 20-08-101-055-0000 20-08-121-044-0000 | 5725 S UNION AVE 1511 W 47TH ST 4948 S LOOMIS BLVD | Owned by City - Owned by City - | RT-4 | 20 NEW CITY | Unverified | - |
| 20-08-101-055-0000 20-08-121-044-0000 20-08-430-012-0000 | 5725 S UNION AVE 1511 W 47TH ST 4948 S LOOMIS BLVD 5434 S HALSTED ST | Owned by City - Owned by City - Owned by City - | RT-4 B3-2 | 20 NEW CITY | Unverified | |
| 20-08-101-055-0000 20-08-121-044-0000 20-08-430-012-0000 20-15-110-025-0000 | 5725 S UNION AVE 1511 W 47TH ST 4948 S LOOMIS BLVD 5434 S HALSTED ST 5652 S PRAIRIE AVE | Owned by City - Owned by City - Owned by City - Owned by City - | RT-4 B3-2 RM-5 | 20 NEW CITY 20 WASHINGTON PARK | Unverified Unverified | |
| 20-08-101-055-0000 20-08-121-044-0000 20-08-430-012-0000 20-15-110-025-0000 20-08-107-027-0000 | 5725 S UNION AVE 1511 W 47TH ST 4948 S LOOMIS BLVD 5434 S HALSTED ST 5652 S PRAIRIE AVE 4741 S ELIZABETH ST | Owned by City - | RT-4 B3-2 RM-5 RS-3 | 20 NEW CITY 20 WASHINGTON PARK 20 NEW CITY | Unverified Unverified Unverified | |
| 20-08-101-055-0000 20-08-121-044-0000 20-08-430-012-0000 20-15-110-025-0000 20-08-107-027-0000 20-08-414-024-0000 | 5725 S UNION AVE 1511 W 47TH ST 4948 S LOOMIS BLVD 5434 S HALSTED ST 5652 S PRAIRIE AVE | Owned by City - | RT-4 B3-2 RM-5 | 20 NEW CITY 20 WASHINGTON PARK 20 NEW CITY 20 NEW CITY | Unverified Unverified | |
| 20-08-101-055-0000 20-08-121-044-0000 20-08-430-012-0000 20-15-110-025-0000 20-08-107-027-0000 | 5725 S UNION AVE 1511 W 47TH ST 4948 S LOOMIS BLVD 5434 S HALSTED ST 5652 S PRAIRIE AVE 4741 S ELIZABETH ST 5218 S GREEN ST | Owned by City - | RT-4 B3-2 RM-5 RS-3 RS-3 | 20 NEW CITY 20 WASHINGTON PARK 20 NEW CITY | Unverified Unverified Unverified Unverified | |
| 20-08-101-055-0000 20-08-121-044-0000 20-08-430-0112-0000 20-15-110-025-0000 20-08-107-027-0000 20-08-414-024-0000 20-08-414-0000 | 5725 S UNION AVE 1511 W 47TH ST 4948 S LOOMIS BLVD 5434 S HALSTED ST 5652 S PRAIRIE AVE 4741 S ELIZABETH ST 5218 S GREEN ST 4844 S RACINE AVE | Owned by City - | RT-4 B3-2 RM-5 RS-3 RS-3 | 20 NEW CITY 20 WASHINGTON PARK 20 NEW CITY 20 NEW CITY 20 NEW CITY | Unverified Unverified Unverified Unverified Unverified | |
| 20-08-101-055-0000 20-08-121-044-0000 20-08-430-012-0000 20-15-110-025-0000 20-08-107-027-0000 20-08-414-024-0000 20-08-115-043-0000 20-08-115-043-0000 | 5725 S UNION AVE 1511 W 47TH ST 4948 S LOOMIS BLVD 5434 S HALSTED ST 5652 S PRAIRIE AVE 4741 S ELIZABETH ST 5218 S GREEN ST 4844 S RACINE AVE 5430 S BISHOP ST | Owned by City - | RT-4 B3-2 RM-5 RS-3 RS-3 RS-3 RS-3 | 20 NEW CITY 20 WASHINGTON PARK 20 NEW CITY 20 NEW CITY 20 NEW CITY 20 NEW CITY | Unverified Unverified Unverified Unverified Unverified Unverified | |
| 20-08-101-055-0000 20-08-121-044-0000 20-08-430-012-0000 20-15-110-025-0000 20-08-107-027-0000 20-08-414-024-0000 20-08-115-043-0000 20-08-318-027-0000 20-08-20-005-00000 20-08-20-005-00000 20-08-128-030-00000 20-08-128-030-00000 | 5725 S UNION AVE 1511 W 47TH ST 4948 S LOOMIS BLVD 5434 S HALSTED ST 5652 S PRAIRIE AVE 4741 S ELIZABETH ST 5218 S GREEN ST 4844 S RACINE AVE 5430 S BISHOP ST 843 W 53RD ST 5359 S MORGAN ST 5022 S ADA ST | Owned by City | RT-4 B3-2 RM-5 RS-3 RS-3 RS-3 RS-3 RS-3 RS-3 | 20 NEW CITY 20 WASHINGTON PARK 20 NEW CITY | Unverified | |
| 20-08-101-055-0000 20-08-121-044-0000 20-08-430-012-0000 20-15-110-025-0000 20-08-107-027-0000 20-08-115-043-0000 20-08-318-027-0000 20-08-421-010-0000 20-08-421-010-0000 20-08-125-021-00000 20-08-125-021-00000 | 5725 S UNION AVE 1511 W 47TH ST 4948 S LOOMIS BLVD 5434 S HALSTED ST 5652 S PRAIRIE AVE 4741 S ELIZABETH ST 5218 S GREEN ST 4844 S RACINE AVE 5430 S BISHOP ST 843 W 53RD ST 5359 S MORGAN ST 5022 S ADA ST 1128 W 51ST ST | Owned by City | RT-4 B3-2 RM-5 RS-3 RS-3 RS-3 RS-3 RS-3 RS-3 RS-3 RS-3 | 20 NEW CITY 20 WASHINGTON PARK 20 NEW CITY | Unverified | |
| 20-08-101-055-0000 20-08-121-044-0000 20-08-430-012-0000 20-15-110-025-0000 20-08-107-027-0000 20-08-414-024-0000 20-08-115-043-0000 20-08-318-027-0000 20-08-20-005-00000 20-08-20-005-00000 20-08-128-030-00000 20-08-128-030-00000 | 5725 S UNION AVE 1511 W 47TH ST 4948 S LOOMIS BLVD 5434 S HALSTED ST 5652 S PRAIRIE AVE 4741 S ELIZABETH ST 5218 S GREEN ST 4844 S RACINE AVE 5430 S BISHOP ST 843 W 53RD ST 5359 S MORGAN ST 5022 S ADA ST | Owned by City | RT-4 B3-2 RM-5 RS-3 RS-3 RS-3 RS-3 RS-3 RS-3 | 20 NEW CITY 20 WASHINGTON PARK 20 NEW CITY | Unverified | |

| 20-08-400-030-0000 | 5128 S MAY ST | Owned by City | - | RS-3 | 20 NEW CITY | Unverified | - |
|------------------------------------------|---------------------------------------------------------|--------------------------------|---|--------------|------------------------------------------|------------------------------------------|-------------|
| 20-08-401-026-0000 | 5104 S ABERDEEN ST | Owned by City | - | B3-2 | 20 NEW CITY | Unverified | - |
| 20-08-402-022-0000 | 5157 S ABERDEEN ST | Owned by City | - | RS-3 | 20 NEW CITY | Unverified | - |
| 20-08-402-036-0000 | 5136 S CARPENTER ST | Owned by City | - | RS-3 | 20 NEW CITY | Unverified | - |
| 20-08-128-038-0000 | 1356 W 51ST ST | Owned by City | - | B3-2 | 20 NEW CITY | Unverified Unverified | |
| 20-15-124-019-0000 20-15-301-006-0000 | 5816 S DR MARTIN LUTHER KING JR DR 5943 S WABASH AVE | Owned by City Owned by City | - | RM-5 RT-4 | 20 WASHINGTON PARK 20 WASHINGTON PARK | Unverified | - |
| 20-15-105-015-0000 | 216 E 56TH ST | Owned by City | _ | RM-5 | 20 WASHINGTON PARK | Unverified | |
| 20-15-105-018-0000 | 230 E 56TH ST | Owned by City | _ | RM-5 | 20 WASHINGTON PARK | Unverified | |
| 20-08-403-026-0000 | 5151 S CARPENTER ST | Owned by City | _ | RS-3 | 20 NEW CITY | Unverified | = = |
| 20-08-406-039-0000 | 914 W 52ND ST | Owned by City | | RS-3 | 20 NEW CITY | Unverified | |
| 20-08-129-025-0000 | 5014 S THROOP ST | Owned by City | - | RS-3 | 20 NEW CITY | Unverified | - |
| 20-08-130-008-0000 | 5021 S THROOP ST | Owned by City | - | RS-3 | 20 NEW CITY | Unverified | - |
| 20-08-130-046-0000 | 1234 W 51ST ST | Owned by City | - | B3-2 | 20 NEW CITY | Unverified | - |
| 20-09-300-009-0000 | 5123 S HALSTED ST | Owned by City | - | C1-2 | 20 NEW CITY | Unverified | |
| 20-09-318-028-0000 | 6255 S STATE ST | Owned by City | - | C1-2 | 20 WASHINGTON PARK | Unverified | |
| 20-09-300-015-0000 | 5137 S HALSTED ST | Owned by City | - | C1-2 | 20 NEW CITY | Unverified | |
| 20-16-218-038-0000 | 5762 S LA SALLE ST | Owned by City | - | RS-3 | 20 ENGLEWOOD | Verified | 4/20/2005 - |
| 20-22-229-040-0000 | 648 E 67TH ST | Owned by City | - | B3-2 | 20 WOODLAWN | Unverified | - |
| 20-21-204-033-0000 | 6214 S STEWART AVE | Owned by City | - | RS-3 | 20 ENGLEWOOD | Unverified | - |
| 20-22-406-034-0000 | 6746 S COTTAGE GROVE AVE | Owned by City | - | C2-2 | 20 WOODLAWN | Unverified | - |
| 20-22-223-019-0000 | 6549 S EVANS AVE | Owned by City | - | RT-4 | 20 WOODLAWN | Unverified | 2/5/2002 |
| 20-16-219-033-0000 20-08-310-009-0000 | 5849 S LA SALLE ST 5223 S LAFLIN ST | Owned by City Owned by City | - | RS-3 RS-3 | 20 ENGLEWOOD 20 NEW CITY | Verified Unverified | 2/5/2002 - |
| 20-17-207-010-0000 | 5545 S GREEN ST | Owned by City | - | RS-3 | 20 NEW CITY 20 ENGLEWOOD | Unverified | - |
| 20-08-406-017-0000 | 929 W 51ST PL | Owned by City | _ | RS-3 | 20 NEW CITY | Partially Verified | |
| 20-22-105-045-0000 | 6636 S MICHIGAN AVE | Owned by City | _ | RS-3 | 20 GREATER GRAND CROSSING | Partially Verified | |
| 20-08-422-042-0000 | 5350 S HALSTED ST | Owned by City | _ | C1-2 | 20 NEW CITY | Unverified | _ |
| 20-15-310-023-0000 | 6028 S CALUMET AVE | Owned by City | | RM-5 | 20 WASHINGTON PARK | Partially Verified | |
| 20-16-404-015-0000 | 5949 S WENTWORTH AVE | Owned by City | - | C1-1 | 20 ENGLEWOOD | Partially Verified | |
| 20-16-102-066-0000 | 5604 S LOWE AVE | Owned by City | - | RS-3 | 20 ENGLEWOOD | Partially Verified | - |
| 20-08-221-035-0000 | 5042 S HALSTED ST | Owned by City | - | C1-2 | 20 NEW CITY | Partially Verified | - |
| 20-09-112-021-0000 | 723 W 50TH ST | Owned by City | - | RS-3 | 20 NEW CITY | Unverified | = = |
| 20-09-308-030-0000 | 5228 S EMERALD AVE | Owned by City | - | RS-3 | 20 NEW CITY | Unverified | |
| 20-16-218-027-0000 | 145 W 57TH PL | Owned by City | - | RS-3 | 20 ENGLEWOOD | Partially Verified | - |
| 20-16-221-036-0000 | 5800 S STATE ST | Owned by City | - | C1-2 | 20 WASHINGTON PARK | Unverified | - |
| 20-16-101-015-0000 | 5539 S EMERALD AVE | Owned by City | - | RS-3 | 20 ENGLEWOOD | Partially Verified | |
| 20-15-124-007-0000 | 5827 S CALUMET AVE | Owned by City | - | RM-5 | 20 WASHINGTON PARK | Unverified | |
| 20-09-308-037-0000 | 5248 S EMERALD AVE | Owned by City | - | RS-3 | 20 NEW CITY | Unverified | - |
| 20-09-301-021-0000 | 5159 S EMERALD AVE | Owned by City | - | RS-3 | 20 NEW CITY | Unverified | - |
| 20-16-115-018-0000 | 5745 S LOWE AVE | Owned by City | - | RS-3 | 20 ENGLEWOOD | Partially Verified | - |
| 20-15-307-022-0000 | 6022 S WABASH AVE | Owned by City | - | RT-4 | 20 WASHINGTON PARK | Unverified | - |
| 20-08-425-019-0000 | 5404 S CARPENTER ST | Owned by City | - | RS-3 | 20 NEW CITY | Unverified | - |
| 20-08-127-041-0000 | 1414 W 51ST ST | Owned by City | - | B3-2 RS-3 | 20 NEW CITY 20 ENGLEWOOD | Unverified Unverified | - |
| 20-16-218-029-0000 20-08-310-015-0000 | 5738 S LA SALLE ST 5212 S BISHOP ST | Owned by City Owned by City | - | RS-3 | 20 NEW CITY | Partially Verified | - |
| 20-08-426-030-0000 | 1022 W GARFIELD BLVD | Owned by City | | RS-3 | 20 NEW CITY | Partially Verified | |
| 20-16-219-020-0000 | 5815 S LA SALLE ST | Owned by City | _ | RS-3 | 20 ENGLEWOOD | Unverified | |
| 20-09-324-024-0000 | 742 W 54TH PL | Owned by City | | RS-3 | 20 NEW CITY | Unverified | |
| 20-22-402-008-0000 | 6723 S RHODES AVE | Owned by City | - | RS-3 | 20 WOODLAWN | Partially Verified | |
| 20-22-203-045-0000 | 6356 S ST LAWRENCE AVE | Owned by City | - | RT-4 | 20 WOODLAWN | Partially Verified | |
| 20-08-303-034-0000 | 5130 S LOOMIS BLVD | Owned by City | - | RT-4 | 20 NEW CITY | Unverified | - |
| 20-08-405-017-0000 | 817 W 51ST ST | Owned by City | - | B3-2 | 20 NEW CITY | Partially Verified | |
| 20-15-307-009-0000 | 6008 S WABASH AVE | Owned by City | - | RT-4 | 20 WASHINGTON PARK | Unverified | - |
| 20-15-121-009-0000 | 5830 S WABASH AVE | Owned by City | - | RT-4 | 20 WASHINGTON PARK | Partially Verified | |
| 20-16-218-048-0000 | 5826 S LA SALLE ST | Owned by City | - | RS-3 | 20 ENGLEWOOD | Partially Verified | |
| 20-16-121-025-0000 | 5820 S UNION AVE | Owned by City | - | RS-3 | 20 ENGLEWOOD | Partially Verified | |
| 20-09-309-025-0000 | 5200 S UNION AVE | Owned by City | - | RS-3 | 20 NEW CITY | Partially Verified | - |
| 20-15-118-013-0000 | 5700 S DR MARTIN LUTHER KING JR DR | Owned by City | - | RM-5 | 20 WASHINGTON PARK | Partially Verified | - |
| 20-22-222-023-0000 | 6500 S EVANS AVE | Owned by City | - | RT-4 | 20 WOODLAWN | Unverified | - |
| 20-08-413-016-0000 20-15-106-025-0000 | 5241 S SANGAMON ST | Owned by City | - | RS-3 | 20 NEW CITY | Unverified | - |
| 20-16-218-028-0000 | 323 E 55TH PL 149 W 57TH PL | Owned by City Owned by City | - | RM-5 RS-3 | 20 WASHINGTON PARK 20 ENGLEWOOD | Partially Verified Partially Verified | - |
| 20-08-302-033-0000 | 5134 S BISHOP ST | Owned by City | | RS-3 | 20 NEW CITY | Unverified | |
| 20-08-416-013-0000 | 5331 S MAY ST | Owned by City | | RS-3 | 20 NEW CITY | Unverified | |
| 20-08-405-028-0000 | 832 W 51ST PL | Owned by City | _ | RS-3 | 20 NEW CITY | Unverified | _ |
| 20-15-404-007-0000 | 6017 S RHODES AVE | Owned by City | | RM-5 | 20 WOODLAWN | Partially Verified | |
| 20-16-407-009-0000 | 333 W 60TH ST | Owned by City | - | RS-3 | 20 ENGLEWOOD | Unverified | |
| 20-16-404-014-0000 | 5945 S WENTWORTH AVE | Owned by City | - | C1-1 | 20 ENGLEWOOD | Partially Verified | - |
| 20-08-407-011-0000 | 829 W 51ST PL | Owned by City | - | RS-3 | 20 NEW CITY | Unverified | - |
| 20-09-308-041-0000 | 5256 S EMERALD AVE | Owned by City | - | RS-3 | 20 NEW CITY | Unverified | - |
| 20-22-401-017-0000 | 6739 S EBERHART AVE | Owned by City | - | RS-3 | 20 WOODLAWN | Unverified | - |
| 20-08-404-019-0000 | 913 W 51ST ST | Owned by City | - | RT-4 | 20 NEW CITY | Unverified | - |
| 20-15-106-018-0000 | 5520 S DR MARTIN LUTHER KING JR DR | Owned by City | - | RM-5 | 20 WASHINGTON PARK | Partially Verified | |
| 20-08-217-042-0000 | 1010 W 51ST ST | Owned by City | - | B3-2 | 20 NEW CITY | Unverified | - |
| 20-15-124-020-0000 | 5820 S DR MARTIN LUTHER KING JR DR | Owned by City | - | RM-5 | 20 WASHINGTON PARK | Partially Verified | - |
| 20-08-124-016-0000 20-16-100-011-0000 | 5037 S ASHLAND AVE 5535 S HALSTED ST | Owned by City Owned by City | - | B3-2 B3-2 | 20 NEW CITY 20 ENGLEWOOD | Unverified Unverified | |
| 20-08-301-030-0000 | 5116 S LAFLIN ST | Owned by City | - | RS-3 | 20 NEW CITY | Partially Verified | - |
| 20-08-416-007-0000 | 5319 S MAY ST | Owned by City | | RS-3 | 20 NEW CITY | Unverified | |
| 20-08-412-030-0000 | 5224 S SANGAMON ST | Owned by City | _ | RS-3 | 20 NEW CITY | Unverified | |
| 20-16-409-008-0000 | 339 W 60TH PL | Owned by City | _ | RS-3 | 20 ENGLEWOOD | Unverified | |
| 20-08-216-006-0000 | 5015 S ABERDEEN ST | Owned by City | _ | RS-3 | 20 NEW CITY | Unverified | _ |
| 20-07-227-044-0000 | 1750 W 51ST ST | Owned by City | - | B3-1 | 20 NEW CITY | Unverified | _ |
| 20-09-308-035-0000 | 5240 S EMERALD AVE | Owned by City | - | RS-3 | 20 NEW CITY | Unverified | - |
| 20-08-317-030-0000 | 5428 S LAFLIN ST | Owned by City | - | RS-3 | 20 NEW CITY | Unverified | - |
| 20-08-407-027-0000 | 832 W 52ND ST | Owned by City | - | RS-3 | 20 NEW CITY | Unverified | - |
| 20-16-102-062-0000 | 5548 S LOWE AVE | Owned by City | - | RS-3 | 20 ENGLEWOOD | Unverified | - |
| 20-08-313-040-0000 | 5340 S LAFLIN ST | Owned by City | - | RS-3 | 20 NEW CITY | Unverified | - |
| 20-15-111-015-0000 | 5628 S CALUMET AVE | Owned by City | - | RM-5 | 20 WASHINGTON PARK | Unverified | - |
| 20-16-400-025-0000 | 312 W 59TH PL | Owned by City | - | RS-3 | 20 ENGLEWOOD | Unverified | - |
| 20-08-219-020-0000 | 854 W 50TH PL | Owned by City | - | RS-3 | 20 NEW CITY | Unverified | - |
| 20-08-426-003-0000 | 5405 S CARPENTER ST | Owned by City | - | RS-3 | 20 NEW CITY | Unverified | - |
| 20-16-221-042-0000 | 5840 S STATE ST | Owned by City | - | C1-2 | 20 WASHINGTON PARK | Unverified | - |
| 20-08-215-008-0000 | 5019 S MAY ST 6024 S WARASH AVE | Owned by City | - | RS-3 | 20 NEW CITY 20 WASHINGTON PARK | Unverified | |
| 20-15-307-023-0000 | 6024 S WABASH AVE | Owned by City | - | RT-4 RS-3 | 20 WASHINGTON PARK 20 NEW CITY | Unverified Partially Verified | |
| 20-08-115-014-0000 20-15-123-022-0000 | 4831 S ELIZABETH ST 5803 S PRAIRIE AVE | Owned by City Owned by City | - | RS-3 B3-3 | 20 NEW CITY 20 WASHINGTON PARK | Partially Verified Partially Verified | |
| 20-08-127-025-0000 | 5016 S LOOMIS BLVD | Owned by City | _ | RT-4 | 20 NEW CITY | Partially Verified | - |
| 20-08-430-016-0000 | 5444 S HALSTED ST | Owned by City | - | B3-2 | 20 NEW CITY | Unverified | _ |
| 20-09-317-030-0000 | 5316 S UNION AVE | Owned by City | - | RS-3 | 20 NEW CITY | Partially Verified | - |
| | | | | | | | |

| 20-08-405-004-0000 | 851 W 51ST ST | Owned by City | - | RS-3 | 20 NEW CITY | Unverified | = | - |
|--------------------|------------------------------------|---------------|---|--------------|---------------------------|--------------------|---|---|
| 20-08-113-023-0000 | 4855 S ADA ST | Owned by City | - | RS-3 | 20 NEW CITY | Unverified | - | - |
| 20-08-216-037-0000 | 1054 W 51ST ST | Owned by City | - | B3-2 | 20 NEW CITY | Partially Verified | - | - |
| 20-23-109-048-0000 | 6468 S UNIVERSITY AVE | Owned by City | - | B1-2 | 20 WOODLAWN | Unverified | - | - |
| 20-08-412-021-0000 | 5200 S SANGAMON ST | Owned by City | - | RS-3 | 20 NEW CITY | Unverified | - | - |
| 20-22-304-015-0000 | 6731 S PRAIRIE AVE | Owned by City | - | RS-3 | 20 GREATER GRAND CROSSING | Partially Verified | _ | _ |
| 20-16-102-018-0000 | 5521 S UNION AVE | Owned by City | _ | RS-3 | 20 ENGLEWOOD | Partially Verified | _ | _ |
| 20-16-221-015-0000 | 5765 S LAFAYETTE AVE | Owned by City | | RS-3 | 20 WASHINGTON PARK | Partially Verified | | |
| | | | - | | | | | - |
| 20-17-215-001-0000 | 813 W 56TH ST | Owned by City | - | B2-3 | 20 ENGLEWOOD | Partially Verified | - | - |
| 20-08-319-006-0000 | 5413 S BISHOP ST | Owned by City | - | RS-3 | 20 NEW CITY | Unverified | - | - |
| 20-08-119-013-0000 | 1352 W 49TH PL | Owned by City | - | RS-3 | 20 NEW CITY | Unverified | - | - |
| 20-08-416-019-0000 | 5349 S MAY ST | Owned by City | - | RS-3 | 20 NEW CITY | Unverified | - | - |
| 20-16-415-007-0000 | 6119 S STEWART AVE | Owned by City | - | RS-3 | 20 ENGLEWOOD | Partially Verified | - | - |
| 20-08-405-024-0000 | 842 W 51ST PL | Owned by City | - | RS-3 | 20 NEW CITY | Partially Verified | - | - |
| 20-08-415-022-0000 | 5357 S RACINE AVE | Owned by City | - | RT-4 | 20 NEW CITY | Unverified | - | - |
| 20-16-219-045-0000 | 5762 S PERRY AVE | Owned by City | _ | M1-1 | 20 WASHINGTON PARK | Partially Verified | - | - |
| 20-16-412-026-0000 | 6073 S LA SALLE ST | Owned by City | _ | RS-3 | 20 ENGLEWOOD | Unverified | _ | _ |
| | | | _ | RT-4 | 20 WOODLAWN | Unverified | | |
| 20-22-223-001-0000 | 6501 S EVANS AVE | Owned by City | - | | | | - | - |
| 20-08-417-001-0000 | 5301 S ABERDEEN ST | Owned by City | - | RS-3 | 20 NEW CITY | Unverified | - | - |
| 20-09-324-015-0000 | 731 W 54TH ST | Owned by City | - | RS-3 | 20 NEW CITY | Unverified | - | - |
| 20-15-402-006-0000 | 6029 S VERNON AVE | Owned by City | - | RM-5 | 20 WOODLAWN | Unverified | - | - |
| 20-15-405-024-0000 | 6042 S CHAMPLAIN AVE | Owned by City | - | RM-5 | 20 WOODLAWN | Partially Verified | - | - |
| 20-16-218-042-0000 | 5808 S LA SALLE ST | Owned by City | - | RS-3 | 20 ENGLEWOOD | Unverified | - | - |
| 20-15-401-025-0000 | 6042 S VERNON AVE | Owned by City | - | RM-5 | 20 WOODLAWN | Partially Verified | - | - |
| 20-22-205-023-0000 | 6312 S LANGLEY AVE | Owned by City | _ | RT-4 | 20 WOODLAWN | Partially Verified | - | - |
| 20-08-417-022-0000 | 5357 S ABERDEEN ST | Owned by City | _ | RS-3 | 20 NEW CITY | Unverified | _ | _ |
| 20-08-122-047-0000 | 1304 W 50TH ST | Owned by City | | RT-4 | 20 NEW CITY | | | |
| | | | - | | | Partially Verified | | - |
| 20-08-428-046-0000 | 5420 S HALSTED ST | Owned by City | - | B3-2 | 20 NEW CITY | Unverified | - | - |
| 20-08-216-028-0000 | 5024 S CARPENTER ST | Owned by City | - | RS-3 | 20 NEW CITY | Unverified | - | - |
| 20-08-310-014-0000 | 5208 S BISHOP ST | Owned by City | - | RS-3 | 20 NEW CITY | Unverified | - | - |
| 20-09-300-021-0000 | 748 W 52ND ST | Owned by City | - | C1-2 | 20 NEW CITY | Partially Verified | - | - |
| 20-16-218-052-0000 | 5836 S LA SALLE ST | Owned by City | - | RS-3 | 20 ENGLEWOOD | Partially Verified | - | - |
| 20-15-113-028-0000 | 5727 S WABASH AVE | Owned by City | - | RT-4 | 20 WASHINGTON PARK | Partially Verified | - | - |
| 20-08-130-010-0000 | 5025 S THROOP ST | Owned by City | _ | RS-3 | 20 NEW CITY | Partially Verified | - | _ |
| 20-08-309-032-0000 | 5224 S LAFLIN ST | Owned by City | _ | RS-3 | 20 NEW CITY | Unverified | _ | _ |
| 20-08-121-024-0000 | 4944 S LOOMIS BLVD | Owned by City | | RT-4 | 20 NEW CITY | Partially Verified | | |
| | | | - | B3-2 | | Unverified | - | - |
| 20-22-401-023-0000 | 6710 S RHODES AVE | Owned by City | - | | 20 WOODLAWN | | - | - |
| 20-16-219-021-0000 | 5817 S LA SALLE ST | Owned by City | - | RS-3 | 20 ENGLEWOOD | Unverified | - | - |
| 20-16-418-003-0000 | 251 W 61ST ST | Owned by City | - | RS-3 | 20 ENGLEWOOD | Unverified | - | - |
| 20-22-215-020-0000 | 6400 S COTTAGE GROVE AVE | Owned by City | - | B3-3 | 20 WOODLAWN | Partially Verified | - | - |
| 20-15-106-020-0000 | 5532 S DR MARTIN LUTHER KING JR DR | Owned by City | - | RM-5 | 20 WASHINGTON PARK | Partially Verified | - | - |
| 20-08-408-043-0000 | 5248 S MAY ST | Owned by City | - | RS-3 | 20 NEW CITY | Unverified | - | - |
| 20-16-114-031-0000 | 5718 S LOWE AVE | Owned by City | - | RS-3 | 20 ENGLEWOOD | Unverified | - | - |
| 20-08-219-012-0000 | 831 W 50TH ST | Owned by City | _ | RS-3 | 20 NEW CITY | Unverified | - | - |
| 20-16-101-048-0000 | 5534 S UNION AVE | Owned by City | _ | RS-3 | 20 ENGLEWOOD | Partially Verified | _ | _ |
| 20-16-121-020-0000 | 5806 S UNION AVE | Owned by City | | RS-3 | 20 ENGLEWOOD | Partially Verified | | |
| | | | - | | | | - | - |
| 20-15-300-015-0000 | 5918 S WABASH AVE | Owned by City | - | RT-4 | 20 WASHINGTON PARK | Unverified | - | - |
| 20-08-420-007-0000 | 839 W 53RD ST | Owned by City | - | RS-3 | 20 NEW CITY | Partially Verified | - | - |
| 20-15-106-021-0000 | 5538 S DR MARTIN LUTHER KING JR DR | Owned by City | - | RM-5 | 20 WASHINGTON PARK | Partially Verified | - | - |
| 20-08-403-021-0000 | 5139 S CARPENTER ST | Owned by City | - | RS-3 | 20 NEW CITY | Unverified | - | - |
| 20-09-324-016-0000 | 729 W 54TH ST | Owned by City | - | RS-3 | 20 NEW CITY | Unverified | - | - |
| 20-08-313-041-0000 | 5344 S LAFLIN ST | Owned by City | - | RS-3 | 20 NEW CITY | Unverified | - | - |
| 20-08-107-029-0000 | 4745 S ELIZABETH ST | Owned by City | - | RS-3 | 20 NEW CITY | Unverified | _ | _ |
| 20-22-401-025-0000 | 6714 S RHODES AVE | Owned by City | _ | RS-3 | 20 WOODLAWN | Unverified | _ | _ |
| 20-08-422-014-0000 | 837 W 53RD PL | Owned by City | | RS-3 | 20 NEW CITY | Partially Verified | | |
| | | | - | | | | | - |
| 20-08-315-007-0000 | 5313 S BISHOP ST | Owned by City | - | RS-3 | 20 NEW CITY | Unverified | - | - |
| 20-09-112-045-0000 | 5022 S UNION AVE | Owned by City | - | RS-3 | 20 NEW CITY | Unverified | - | - |
| 20-15-306-013-0000 | 6039 S STATE ST | Owned by City | - | B1-2 | 20 WASHINGTON PARK | Unverified | - | - |
| 20-09-309-042-0000 | 5244 S UNION AVE | Owned by City | - | RS-3 | 20 NEW CITY | Partially Verified | - | - |
| 20-16-216-053-0000 | 327 W 58TH ST | Owned by City | - | RS-3 | 20 ENGLEWOOD | Partially Verified | - | - |
| 20-22-310-042-0000 | 6848 S CALUMET AVE | Owned by City | - | RS-3 | 20 GREATER GRAND CROSSING | Unverified | - | - |
| 20-08-404-016-0000 | 921 W 51ST ST | Owned by City | - | RT-4 | 20 NEW CITY | Unverified | - | - |
| 20-08-303-033-0000 | 5128 S LOOMIS BLVD | Owned by City | - | RT-4 | 20 NEW CITY | Unverified | - | - |
| 20-08-217-001-0000 | 5003 S CARPENTER ST | Owned by City | _ | RS-3 | 20 NEW CITY | Unverified | - | _ |
| 20-08-405-016-0000 | 819 W 51ST ST | Owned by City | _ | RS-3 | 20 NEW CITY | Unverified | _ | _ |
| 20-15-303-002-0000 | 5903 S INDIANA AVE | | | RM-5 | 20 WASHINGTON PARK | Partially Verified | | |
| | | Owned by City | - | | | | - | - |
| 20-16-405-034-0000 | 31 W 59TH ST | Owned by City | - | C1-2 | 20 WASHINGTON PARK | Unverified | - | - |
| 20-16-101-061-0000 | 5626 S UNION AVE | Owned by City | - | RS-3 | 20 ENGLEWOOD | Unverified | - | - |
| 20-16-100-054-0000 | 5606 S EMERALD AVE | Owned by City | - | RS-3 | 20 ENGLEWOOD | Partially Verified | - | - |
| 20-08-215-015-0000 | 5035 S MAY ST | Owned by City | - | RS-3 | 20 NEW CITY | Unverified | - | - |
| 20-17-207-020-0000 | 5538 S HALSTED ST | Owned by City | - | B3-2 | 20 ENGLEWOOD | Partially Verified | - | - |
| 20-08-428-045-0000 | 5418 S HALSTED ST | Owned by City | - | B3-2 | 20 NEW CITY | Unverified | = | - |
| 20-15-420-001-0000 | 601 E 62ND ST | Owned by City | - | RM-5 | 20 WOODLAWN | Unverified | - | - |
| 20-08-215-004-0000 | 5009 S MAY ST | Owned by City | - | RS-3 | 20 NEW CITY | Unverified | = | - |
| 20-16-404-012-0000 | 5939 S WENTWORTH AVE | Owned by City | - | C1-1 | 20 ENGLEWOOD | Unverified | _ | _ |
| 20-16-404-018-0000 | 5955 S WENTWORTH AVE | Owned by City | _ | C1-1 | 20 ENGLEWOOD | Unverified | - | _ |
| 20-08-220-001-0000 | 5035 S MORGAN ST | Owned by City | - | RS-3 | 20 NEW CITY | Unverified | _ | |
| | | | - | | | | - | - |
| 20-08-127-042-0000 | 1412 W 51ST ST | Owned by City | - | B3-2 | 20 NEW CITY | Unverified | - | - |
| 20-08-412-023-0000 | 5204 S SANGAMON ST | Owned by City | - | RS-3 | 20 NEW CITY | Unverified | - | - |
| 20-08-315-024-0000 | 5347 S BISHOP ST | Owned by City | - | RS-3 | 20 NEW CITY | Partially Verified | - | - |
| 20-16-404-020-0000 | 5902 S LA SALLE ST | Owned by City | - | RS-3 | 20 ENGLEWOOD | Unverified | - | - |
| 20-15-315-059-0000 | 6224 S PRAIRIE AVE | Owned by City | - | RM-5 | 20 WASHINGTON PARK | Partially Verified | - | - |
| 20-22-222-031-0000 | 6518 S EVANS AVE | Owned by City | - | RT-4 | 20 WOODLAWN | Partially Verified | - | - |
| 20-08-411-010-0000 | 5217 S CARPENTER ST | Owned by City | - | RS-3 | 20 NEW CITY | Unverified | - | - |
| 20-16-219-014-0000 | 5801 S LA SALLE ST | Owned by City | _ | RS-3 | 20 ENGLEWOOD | Unverified | - | _ |
| 20-09-300-011-0000 | 5129 S HALSTED ST | Owned by City | _ | C1-2 | 20 NEW CITY | Unverified | _ | _ |
| | | | | C1-2 RM-5 | 20 WASHINGTON PARK | | _ | Ī |
| 20-15-123-003-0000 | 5821 S PRAIRIE AVE | Owned by City | - | | | Partially Verified | - | - |
| 20-08-416-017-0000 | 5343 S MAY ST | Owned by City | - | RS-3 | 20 NEW CITY | Unverified | - | - |
| 20-16-219-029-0000 | 5837 S LA SALLE ST | Owned by City | - | RS-3 | 20 ENGLEWOOD | Unverified | - | - |
| 20-22-202-028-0000 | 6330 S RHODES AVE | Owned by City | - | RT-4 | 20 WOODLAWN | Partially Verified | - | - |
| 20-22-228-027-0000 | 6614 S CHAMPLAIN AVE | Owned by City | - | RT-4 | 20 WOODLAWN | Partially Verified | - | - |
| 20-09-112-012-0000 | 745 W 50TH ST | Owned by City | - | B3-2 | 20 NEW CITY | Unverified | = | - |
| 20-08-409-024-0000 | 5202 S ABERDEEN ST | Owned by City | - | RS-3 | 20 NEW CITY | Unverified | - | - |
| 20-08-410-020-0000 | 5249 S ABERDEEN ST | Owned by City | - | RS-3 | 20 NEW CITY | Unverified | - | - |
| 20-08-430-007-0000 | 825 W 54TH PL | Owned by City | _ | RS-3 | 20 NEW CITY | Unverified | = | _ |
| 20-08-407-007-0000 | 839 W 51ST PL | Owned by City | _ | RS-3 | 20 NEW CITY | Partially Verified | _ | |
| | | | - | | | | - | - |
| 20-16-412-027-0000 | 6075 S LA SALLE ST | Owned by City | - | RS-3 | 20 ENGLEWOOD | Unverified | - | - |
| 20-09-301-023-0000 | 5108 S UNION AVE | Owned by City | - | C1-2 | 20 NEW CITY | Unverified | - | - |
| 20-09-316-027-0000 | 5314 S EMERALD AVE | Owned by City | - | RS-3 | 20 NEW CITY | Unverified | = | - |
| 20-15-306-010-0000 | 6020 S STATE ST | Owned by City | - | C1-2 | 20 WASHINGTON PARK | Partially Verified | - | - |
| | | | | | 00 511015111000 | University and | | |
| 20-16-219-026-0000 | 5829 S LA SALLE ST | Owned by City | - | RS-3 | 20 ENGLEWOOD | Unverified | - | - |

| 20-08-428-036-0000 | 820 W 54TH PL | Owned by City | - | RS-3 | 20 NEW CITY | Unverified | = | - |
|----------------------------------------------------------------------------------------------------------------------------------------------------------------------------------------------------|----------------------------------------------------------------------------------------------------------------------------------------------------------------------------------|--------------------------------------------------------------------------------------------------------------------------------------|-------------|----------------------------------------------|--------------------------------------------------------------------------------------------------------|------------------------------------------------------------------------------------------------------------------|----------------------------|---|
| 20-08-422-041-0000 | 5346 S HALSTED ST | Owned by City | - | C1-2 | 20 NEW CITY | Partially Verified | - | - |
| 20-08-407-032-0000 | 818 W 52ND ST | Owned by City | - | RS-3 | 20 NEW CITY | Unverified | - | - |
| 20-09-309-032-0000 | 5218 S UNION AVE | Owned by City | - | RS-3 | 20 NEW CITY | Unverified | - | - |
| 20-15-307-011-0000 | 6006 S MICHIGAN AVE | Owned by City | - | RM-5 | 20 WASHINGTON PARK | Unverified | = | - |
| 20-15-121-007-0000 | 5822 S MICHIGAN AVE | Owned by City | - | RM-5 | 20 WASHINGTON PARK | Partially Verified | - | _ |
| 20-08-124-027-0000 | 5004 S JUSTINE ST | Owned by City | _ | RT-4 | 20 NEW CITY | Unverified | _ | _ |
| 20-08-314-024-0000 | 5359 S LAFLIN ST | Owned by City | | RS-3 | 20 NEW CITY | Partially Verified | | |
| 20-08-420-024-0000 | | | - | | 20 NEW CITY | | - | - |
| | 838 W 53RD PL | Owned by City | - | RS-3 | | Unverified | - | - |
| 20-08-426-001-0000 | 5401 S CARPENTER ST | Owned by City | - | RS-3 | 20 NEW CITY | Unverified | - | - |
| 20-08-407-028-0000 | 828 W 52ND ST | Owned by City | - | RS-3 | 20 NEW CITY | Unverified | = | - |
| 20-08-303-030-0000 | 5122 S LOOMIS BLVD | Owned by City | - | RT-4 | 20 NEW CITY | Unverified | - | - |
| 20-08-219-001-0000 | 857 W 50TH ST | Owned by City | - | RS-3 | 20 NEW CITY | Unverified | - | - |
| 20-15-401-024-0000 | 6040 S VERNON AVE | Owned by City | - | RM-5 | 20 WOODLAWN | Partially Verified | = | - |
| 20-09-317-029-0000 | 5314 S UNION AVE | Owned by City | - | RS-3 | 20 NEW CITY | Unverified | - | _ |
| 20-08-427-035-0000 | 910 W 54TH PL | Owned by City | _ | RS-3 | 20 NEW CITY | Unverified | = | _ |
| 20-08-121-020-0000 | 4934 S LOOMIS BLVD | Owned by City | _ | RT-4 | 20 NEW CITY | Unverified | _ | _ |
| 20-08-112-025-0000 | 4859 S LOOMIS BLVD | Owned by City | _ | RS-3 | 20 NEW CITY | Unverified | | |
| | | | - | | | | - | - |
| 20-08-302-025-0000 | 5159 S LAFLIN ST | Owned by City | - | RS-3 | 20 NEW CITY | Unverified | - | - |
| 20-16-219-005-0000 | 5749 S LA SALLE ST | Owned by City | - | RS-3 | 20 ENGLEWOOD | Unverified | - | - |
| 20-08-429-010-0000 | 917 W 54TH PL | Owned by City | - | RS-3 | 20 NEW CITY | Unverified | = | - |
| 20-08-408-032-0000 | 5220 S MAY ST | Owned by City | - | RS-3 | 20 NEW CITY | Unverified | - | - |
| 20-09-318-043-0000 | 5346 S UNION AVE | Owned by City | - | RS-3 | 20 NEW CITY | Partially Verified | - | - |
| 20-16-414-048-0000 | 6048 S STATE ST | Owned by City | - | C1-2 | 20 WASHINGTON PARK | Partially Verified | - | - |
| 20-16-220-030-0000 | 5746 S LAFAYETTE AVE | Owned by City | - | RS-3 | 20 WASHINGTON PARK | Unverified | - | - |
| 20-09-329-024-0000 | 654 W GARFIELD BLVD | Owned by City | - | RS-3 | 20 NEW CITY | Unverified | - | - |
| 20-08-303-019-0000 | 5135 S BISHOP ST | Owned by City | _ | RS-3 | 20 NEW CITY | Unverified | _ | _ |
| 20-08-217-039-0000 | 1020 W 51ST ST | Owned by City | | B3-2 | 20 NEW CITY | Unverified | | |
| | | | | | | | | |
| 20-08-125-006-0000 | 5011 S JUSTINE ST | Owned by City | - | RT-4 | 20 NEW CITY | Unverified | - | - |
| 20-08-318-030-0000 | 5440 S BISHOP ST | Owned by City | - | RS-3 | 20 NEW CITY | Unverified | - | - |
| 20-08-125-034-0000 | 5034 S LAFLIN ST | Owned by City | - | RT-4 | 20 NEW CITY | Partially Verified | = | - |
| 20-09-300-027-0000 | 5114 S EMERALD AVE | Owned by City | - | RS-3 | 20 NEW CITY | Unverified | - | - |
| 20-08-217-008-0000 | 5021 S CARPENTER ST | Owned by City | - | RS-3 | 20 NEW CITY | Unverified | = | - |
| 20-08-310-002-0000 | 5205 S LAFLIN ST | Owned by City | - | RS-3 | 20 NEW CITY | Unverified | - | - |
| 20-22-227-031-0000 | 6614 S ST LAWRENCE AVE | Owned by City | _ | RT-4 | 20 WOODLAWN | Partially Verified | = | _ |
| 20-09-325-017-0000 | 602 W 54TH PL | Owned by City | _ | RS-3 | 20 NEW CITY | Unverified | _ | _ |
| 20-15-100-017-0000 | 5536 S WABASH AVE | Owned by City | | RT-4 | 20 WASHINGTON PARK | Partially Verified | | |
| 20-16-402-002-0000 | | | | RS-3 | 20 ENGLEWOOD | | | |
| | 351 W 59TH PL | Owned by City | - | | | Unverified | - | - |
| 20-16-415-040-0000 | 339 W 61ST ST | Owned by City | - | RS-3 | 20 ENGLEWOOD | Partially Verified | - | - |
| 20-21-205-036-0000 | 6442 S YALE AVE | Owned by City | - | RT-4 | 20 ENGLEWOOD | Partially Verified | - | - |
| 20-08-416-002-0000 | 5307 S MAY ST | Owned by City | - | RS-3 | 20 NEW CITY | Unverified | - | - |
| 20-08-427-014-0000 | 925 W 54TH ST | Owned by City | - | RS-3 | 20 NEW CITY | Unverified | - | - |
| 20-09-112-020-0000 | 725 W 50TH ST | Owned by City | - | RS-3 | 20 NEW CITY | Unverified | = | - |
| 20-16-215-013-0000 | 5700 S STATE ST | Owned by City | - | C1-2 | 20 WASHINGTON PARK | Partially Verified | - | - |
| 20-08-216-019-0000 | 5000 S CARPENTER ST | Owned by City | _ | RS-3 | 20 NEW CITY | Unverified | - | _ |
| 20-08-116-024-0000 | 4912 S JUSTINE ST | Owned by City | _ | RT-4 | 20 NEW CITY | Unverified | _ | _ |
| | | | _ | RS-3 | 20 NEW CITY | Unverified | | |
| 20-08-214-032-0000 | 5024 S MAY ST | Owned by City | - | | | | - | - |
| 20-08-409-042-0000 | 5248 S ABERDEEN ST | Owned by City | - | RS-3 | 20 NEW CITY | Unverified | - | - |
| 20-08-216-016-0000 | 5041 S ABERDEEN ST | Owned by City | - | RS-3 | 20 NEW CITY | Unverified | - | - |
| 20-08-129-033-0000 | 5036 S THROOP ST | Owned by City | - | RS-3 | 20 NEW CITY | Partially Verified | = | - |
| 20-08-406-008-0000 | 5151 S MORGAN ST | Owned by City | - | RS-3 | 20 NEW CITY | Partially Verified | - | - |
| 20-08-216-009-0000 | 5021 S ABERDEEN ST | Owned by City | - | RS-3 | 20 NEW CITY | Unverified | = | - |
| 20-16-220-028-0000 | 5742 S LAFAYETTE AVE | Owned by City | - | RS-3 | 20 WASHINGTON PARK | Unverified | = | - |
| 20-08-130-012-0000 | 5031 S THROOP ST | Owned by City | - | RS-3 | 20 NEW CITY | Unverified | - | _ |
| 20-08-415-027-0000 | 5312 S MAY ST | Owned by City | _ | RS-3 | 20 NEW CITY | Partially Verified | _ | _ |
| 20-08-302-030-0000 | 5128 S BISHOP ST | Owned by City | _ | RS-3 | 20 NEW CITY | Unverified | | |
| | | | - | | | | - | - |
| 20-16-415-025-0000 | 313 W 61ST ST | Owned by City | - | RS-3 | 20 ENGLEWOOD | Unverified | - | - |
| 20-09-317-017-0000 | 5341 S EMERALD AVE | Owned by City | - | RS-3 | 20 NEW CITY | Partially Verified | - | - |
| 20-15-124-024-0000 | 5830 S DR MARTIN LUTHER KING JR DR | Owned by City | - | RM-5 | 20 WASHINGTON PARK | Partially Verified | - | - |
| 20-16-209-012-0000 | 334 W 58TH ST | Owned by City | - | RS-3 | 20 ENGLEWOOD | Unverified | = | - |
| 20-15-124-008-0000 | 5829 S CALUMET AVE | Owned by City | - | RM-5 | 20 WASHINGTON PARK | Unverified | - | - |
| 20-15-117-007-0000 | 5731 S PRAIRIE AVE | Owned by City | - | RM-5 | 20 WASHINGTON PARK | Unverified | - | - |
| 20-08-417-033-0000 | 5324 S CARPENTER ST | Owned by City | - | RS-3 | 20 NEW CITY | Partially Verified | = | - |
| 20-08-216-013-0000 | 5033 S ABERDEEN ST | Owned by City | - | RS-3 | 20 NEW CITY | Unverified | - | - |
| 20-08-422-011-0000 | 843 W 53RD PL | Owned by City | _ | RS-3 | 20 NEW CITY | Partially Verified | = | _ |
| 20-08-408-024-0000 | 5200 S MAY ST | Owned by City | _ | RS-3 | 20 NEW CITY | Unverified | _ | _ |
| 20-08-404-017-0000 | 919 W 51ST ST | Owned by City | | RT-4 | 20 NEW CITY | Unverified | | |
| 20-08-407-020-0000 | | | - | | | | - | - |
| | 850 W 52ND ST | Owned by City | - | RS-3 | 20 NEW CITY | Unverified | - | - |
| 20-16-219-019-0000 | 5813 S LA SALLE ST | Owned by City | - | RS-3 | 20 ENGLEWOOD | Unverified | - | - |
| 20-08-407-008-0000 | 835 W 51ST PL | Owned by City | - | RS-3 | 20 NEW CITY | Partially Verified | - | - |
| 20-15-315-021-0000 | 6242 S INDIANA AVE | Owned by City | - | RM-5 | 20 WASHINGTON PARK | Partially Verified | - | - |
| 20-16-115-022-0000 | 5755 S LOWE AVE | Owned by City | - | RS-3 | 20 ENGLEWOOD | Partially Verified | - | - |
| 20-15-114-007-0000 | 5715 S WABASH AVE | Owned by City | - | RT-4 | 20 WASHINGTON PARK | Unverified | - | - |
| 20-08-302-029-0000 | 5124 S BISHOP ST | Owned by City | - | RS-3 | 20 NEW CITY | Unverified | - | - |
| 20-15-309-018-0000 | 6018 S PRAIRIE AVE | Owned by City | - | RM-5 | 20 WASHINGTON PARK | Partially Verified | - | - |
| 20-08-124-029-0000 | 5010 S JUSTINE ST | Owned by City | - | RT-4 | 20 NEW CITY | Unverified | - | - |
| 20-08-428-031-0000 | 834 W 54TH PL | Owned by City | - | RS-3 | 20 NEW CITY | Unverified | - | - |
| 20-08-407-001-0000 | 857 W 51ST PL | Owned by City | _ | RS-3 | 20 NEW CITY | Unverified | _ | _ |
| 20-22-213-010-0000 | 6427 S CHAMPLAIN AVE | Owned by City | | RT-4 | 20 WOODLAWN | Unverified | | _ |
| | | Owned by City | | | | | | |
| 20-09-301-040-0000 | 5150 S UNION AVE | | - | RS-3 | 20 NEW CITY | Unverified | - | - |
| 20-08-111-003-0000 | 4805 S BISHOP ST | Owned by City | - | RT-4 | 20 NEW CITY | Unverified | - | - |
| 20-08-410-019-0000 | 5247 S ABERDEEN ST | Owned by City | - | RS-3 | 20 NEW CITY | Unverified | - | - |
| 20-08-430-028-0000 | 818 W GARFIELD BLVD | Owned by City | - | B3-2 | 20 NEW CITY | Unverified | - | - |
| 20-15-116-022-0000 | 5740 S PRAIRIE AVE | Owned by City | - | RM-5 | 20 WASHINGTON PARK | Unverified | - | - |
| 20-16-415-033-0000 | 6104 S PRINCETON AVE | Owned by City | - | RS-3 | 20 ENGLEWOOD | Partially Verified | - | - |
| 20-09-112-042-0000 | 5016 S UNION AVE | Owned by City | - | RS-3 | 20 NEW CITY | Unverified | - | - |
| 20-08-217-015-0000 | 5037 S CARPENTER ST | Owned by City | - | RS-3 | 20 NEW CITY | Unverified | _ | _ |
| 20-08-401-029-0000 | 5114 S ABERDEEN ST | Owned by City | _ | RS-3 | 20 NEW CITY | Unverified | _ | _ |
| 20-08-401-029-0000 | 5224 S EMERALD AVE | | - | RS-3 | 20 NEW CITY | Unverified | _ | - |
| | | Owned by City | - | | | | - | - |
| 20-15-304-017-0000 | 5959 S PRAIRIE AVE | Owned by City | - | RM-5 | 20 WASHINGTON PARK | Unverified | - | - |
| 20-16-220-009-0000 | | Owned by City | - | RS-3 | 20 WASHINGTON PARK | Partially Verified | - | - |
| | 5755 S PERRY AVE | | _ | RS-3 | 20 NEW CITY | Unverified | - | - |
| 20-08-214-039-0000 | 5042 S MAY ST | Owned by City | | | | | | |
| | | Owned by City Owned by City | - | RS-3 | 20 NEW CITY | Unverified | - | - |
| 20-08-214-039-0000 | 5042 S MAY ST | | - | RS-3 RS-3 | 20 NEW CITY 20 NEW CITY | Unverified Partially Verified | - | - |
| 20-08-214-039-0000 20-08-402-007-0000 | 5042 S MAY ST 5119 S ABERDEEN ST | Owned by City Owned by City | - | | 20 NEW CITY | Partially Verified | - | - |
| 20-08-214-039-0000 20-08-402-007-0000 20-09-301-043-0000 20-08-429-013-0000 | 5042 S MAY ST 5119 S ABERDEEN ST 5158 S UNION AVE 907 W 54TH PL | Owned by City Owned by City Owned by City | - - - | RS-3 RS-3 | 20 NEW CITY 20 NEW CITY | Partially Verified Partially Verified | - | - |
| 20-08-214-039-0000 20-08-402-007-0000 20-09-301-043-0000 20-08-429-013-0000 20-08-217-037-0000 | 5042 S MAY ST 5119 S ABERDEEN ST 5158 S UNION AVE 907 W 54TH PL 1024 W 51ST ST | Owned by City Owned by City Owned by City Owned by City | - | RS-3 RS-3 B3-2 | 20 NEW CITY 20 NEW CITY 20 NEW CITY | Partially Verified Partially Verified Unverified | - | - |
| 20-08-214-039-0000 20-08-402-007-0000 20-09-301-043-0000 20-08-429-013-0000 20-08-217-037-0000 20-09-308-034-0000 | 5042 S MAY ST 5119 S ABERDEEN ST 5158 S UNION AVE 907 W 54TH PL 1024 W 515T ST 5338 S EMERALD AVE | Owned by City Owned by City Owned by City Owned by City Owned by City | - - | RS-3 RS-3 B3-2 RS-3 | 20 NEW CITY 20 NEW CITY 20 NEW CITY 20 NEW CITY | Partially Verified Partially Verified Unverified Partially Verified | - | - |
| 20-08-214-039-0000 20-08-402-007-0000 20-09-301-043-0000 20-08-429-013-0000 20-08-217-037-0000 20-09-308-034-0000 20-15-304-024-0000 | 5042 S MAY ST 5119 S ABERDEEN ST 5158 S UNION AVE 907 W 54TH PL 1024 W 515T ST 5338 S EMERALD AVE 5913 S CALUMET AVE | Owned by City Owned by City Owned by City Owned by City Owned by City Owned by City | - - | RS-3 RS-3 B3-2 RS-3 RM-5 | 20 NEW CITY 20 WASHINGTON PARK | Partially Verified Partially Verified Unverified Partially Verified Partially Verified | - - - - - | - |
| 20-08-214-039-0000 20-08-402-007-0000 20-09-301-043-0000 20-08-429-013-0000 20-08-217-037-0000 20-09-308-034-0000 20-15-304-024-0000 20-09-316-036-0000 | 5042 S MAY ST 5119 S ABERDEEN ST 5158 S UNION AVE 907 W 54TH PL 1024 W 51ST ST 5338 S EMERALD AVE 5913 S CALUMET AVE 5338 S EMERALD AVE | Owned by City | - - | RS-3 RS-3 B3-2 RS-3 RM-5 RS-3 | 20 NEW CITY 20 NEW CITY 20 NEW CITY 20 NEW CITY 20 WASHINGTON PARK 20 NEW CITY | Partially Verified Partially Verified Unverified Partially Verified Partially Verified Unverified | - - - - - - | - |
| 20-08-214-039-0000 20-08-402-007-0000 20-09-301-043-0000 20-08-217-037-0000 20-08-217-037-0000 20-09-308-034-0000 20-15-304-024-0000 20-09-316-036-0000 20-08-318-002-0000 | 5042 S MAY ST 5119 S ABERDEEN ST 5158 S UNION AVE 907 W 54TH PL 1024 W 51ST ST 5338 S EMERALD AVE 5913 S CALUMET AVE 5338 S EMERALD AVE 5405 S LAFLIN ST | Owned by City Owned by City | - - | RS-3 RS-3 B3-2 RS-3 RM-5 RS-3 | 20 NEW CITY 20 WASHINGTON PARK 20 NEW CITY 20 NEW CITY | Partially Verified Partially Verified Unverified Partially Verified Partially Verified Unverified Unverified | - | - |
| 20-08-214-039-0000 20-08-402-007-0000 20-09-301-043-0000 20-08-219-013-0000 20-08-217-037-0000 20-09-308-034-0000 20-09-316-036-0000 | 5042 S MAY ST 5119 S ABERDEEN ST 5158 S UNION AVE 907 W 54TH PL 1024 W 51ST ST 5338 S EMERALD AVE 5913 S CALUMET AVE 5338 S EMERALD AVE | Owned by City | - - | RS-3 RS-3 B3-2 RS-3 RM-5 RS-3 | 20 NEW CITY 20 NEW CITY 20 NEW CITY 20 NEW CITY 20 WASHINGTON PARK 20 NEW CITY | Partially Verified Partially Verified Unverified Partially Verified Partially Verified Unverified | - | - |

| 20-08-426-002-0000 | | | | | | | |
|-----------------------------------------------------------------------------------------------------------------------------------------------------------------------------------------------------------------------------------------------------------------------------------------------------------------------------------------------------------------------------------------------------------------------------------------------------------------------------------------------------------------------------------------------------------------------------------------------------------------------------------------------------------------------------------------------------------------------------------------------------------------------------------------------------------------------------------------------------------------------------------------------------------------------------------------------------------------------------------------------------------------------------|---------------------------------------------------------------------------------------------------------------------------------------------------------------------------------------------------------------------------------------------------------------------------------------------------------------------------------------------------------------------------------------------------------------------------------------------------------------------------------------------------------------------------------------------------------------------------------------------------------------------------------------------------------------------------------------------------------------------------------------------------------------------------------------------------------------------------------------------------------------------------------------------------------|-------------------------------------------------------------------------------------------------------------------------------------------------------------------------------------------------------------------------------------------------------------------------------------------------------------------------------------------------------------------------------------------------------------------------------------------------------------------------------------------------------------------------------------------------------------------------------------------------------------------------------------------------------------------------------------------------------------------------------------------------------------------------------------------------------------------------------------------------------------------------------------------------------------------------------------------------------------------------------------------------------------------------------------------------------------------------------------------------------------------------------------------------------------------------------------------------------------------------------------------------------------------|----------------------------------------------------------------------------------------------------------------------------------------------------------------------|--------------------------------------------------------------------------------------------------------------------------------------------------------------------------------------------------------------------------------------------------------------------------------------------------------------------------------------------------------------------------------------------------------------------------------------------------------------------------------------------------------------------------------------------------------------------------------------------------------------------------------------------------------------------------------------------------------------------------------------------------------------------------------------------------------------------------------------------------------------------------------------------------------------------------------------------------------------------------------------------------------------------------------------------------------------------------------------------------------------------------------------------------------------------------------------------------------------------------------------------------------------------------------------------------------------------------------------------------------------------------------------------------------------------------------------------------------------------------------------------------------------------------------------------------------------------------------------------------------------------------------------------------------------------------------------------------------------------------------------------------------------------------------------------------------------------------------------------------------------------------------------------------------------------------------------------------------------------------------------------------------------------------------------------------------------------------------------------------------------------------------|---------------------------------------------------------------------------------------------------------------------------------------------------------------------------------------------------------------------------------------------------------------------------------------------------------------------------------------------------------------------------------------------------------------------------------------------------------------------------------------------------------------------------------------------------------------------------------------------------------------------------------------------------------------------------------------------------------------------------------------------------|---|---|
| | 5403 S CARPENTER ST | Owned by City - | RS-3 | 20 NEW CITY | Unverified | - | - |
| 20-16-409-018-0000 | 340 W 61ST ST | Owned by City - | RS-3 | 20 ENGLEWOOD | Unverified | - | - |
| 20-16-411-035-0000 | 6050 S LA SALLE ST | Owned by City - | RS-3 | 20 ENGLEWOOD | Partially Verified | - | - |
| 20-16-209-013-0000 | 332 W 58TH ST | Owned by City - | RS-3 | 20 ENGLEWOOD | Unverified | - | - |
| 20-16-221-001-0000 | 5729 S LAFAYETTE AVE | Owned by City - | RS-3 | 20 WASHINGTON PARK | Partially Verified | - | - |
| 20-08-301-037-0000 | 5132 S LAFLIN ST | Owned by City - | RS-3 | 20 NEW CITY | Unverified | - | - |
| 20-08-313-039-0000 | 5338 S LAFLIN ST | Owned by City - | RS-3 | 20 NEW CITY | Unverified | - | - |
| 20-16-409-023-0000 | 328 W 61ST ST | Owned by City - | RS-3 | 20 ENGLEWOOD | Unverified | - | - |
| 20-08-404-008-0000 | 941 W 51ST ST | Owned by City - | RT-4 | 20 NEW CITY | Unverified | - | - |
| 20-16-219-013-0000 | 5769 S LA SALLE ST | Owned by City - | RS-3 | 20 ENGLEWOOD | Unverified | - | - |
| 20-09-112-007-0000 | 5013 S HALSTED ST | Owned by City - | B3-2 | 20 NEW CITY | Unverified | - | - |
| 20-08-303-015-0000 | 5125 S BISHOP ST | Owned by City - | RS-3 | 20 NEW CITY | Unverified | = | - |
| 20-22-229-022-0000 | 6610 S LANGLEY AVE | Owned by City - | RT-4 | 20 WOODLAWN | Partially Verified | = | - |
| 20-08-302-034-0000 | 5136 S BISHOP ST | Owned by City - | RS-3 | 20 NEW CITY | Unverified | - | - |
| 20-08-216-030-0000 | 5028 S CARPENTER ST | Owned by City - | RS-3 | 20 NEW CITY | Unverified | = | - |
| 20-16-409-034-0000 | 355 W 60TH PL | Owned by City - | RS-3 | 20 ENGLEWOOD | Unverified | - | - |
| 20-16-209-011-0000 | 336 W 58TH ST | Owned by City - | RS-3 | 20 ENGLEWOOD | Unverified | = | - |
| 20-16-220-010-0000 | 5757 S PERRY AVE | Owned by City - | RS-3 | 20 WASHINGTON PARK | Partially Verified | - | - |
| 20-16-218-041-0000 | 5800 S LA SALLE ST | Owned by City - | RS-3 | 20 ENGLEWOOD | Unverified | - | - |
| 20-22-402-007-0000 | 6721 S RHODES AVE | Owned by City - | RS-3 | 20 WOODLAWN | Partially Verified | - | - |
| 20-08-428-047-0000 | 5422 S HALSTED ST | Owned by City - | B3-2 | 20 NEW CITY | Unverified | - | - |
| 20-09-324-020-0000 | 721 W 54TH ST | Owned by City - | RS-3 | 20 NEW CITY | Unverified | - | - |
| 20-15-122-026-0000 | 5819 S PRAIRIE AVE | Owned by City - | RM-5 | 20 WASHINGTON PARK | Partially Verified | - | - |
| 20-16-218-047-0000 | 5824 S LA SALLE ST | Owned by City - | RS-3 | 20 ENGLEWOOD | Partially Verified | - | - |
| 20-08-417-006-0000 | 5313 S ABERDEEN ST | Owned by City - | RS-3 | 20 NEW CITY | Unverified | - | - |
| 20-08-319-007-0000 | 5417 S BISHOP ST | Owned by City - | RS-3 | 20 NEW CITY | Unverified | - | - |
| 20-08-419-013-0000 | 935 W 53RD ST | Owned by City - | RS-3 | 20 NEW CITY | Unverified | - | - |
| 20-08-422-027-0000 | 836 W 54TH ST | Owned by City - | RS-3 | 20 NEW CITY | Unverified | - | - |
| 20-16-405-013-0000 | 5925 S LA SALLE ST | Owned by City - | RS-3 | 20 ENGLEWOOD | Partially Verified | - | - |
| 20-09-316-009-0000 | 5323 S HALSTED ST | Owned by City - | C1-2 | 20 NEW CITY | Partially Verified | - | - |
| 20-15-306-020-0000 | 6004 S WABASH AVE | Owned by City - | RT-4 | 20 WASHINGTON PARK | Unverified | - | - |
| 20-08-216-043-0000 | 1042 W 51ST ST | Owned by City - | B3-2 | 20 NEW CITY | Unverified | - | - |
| 20-22-223-028-0000 | 6518 S COTTAGE GROVE AVE | Owned by City - | C1-2 | 20 WOODLAWN | Partially Verified | - | - |
| 20-16-221-028-0000 | 18 W 59TH ST | Owned by City - | RS-3 | 20 WASHINGTON PARK | Unverified | - | - |
| 20-16-102-080-0000 | 5640 S LOWE AVE | Owned by City - | RS-3 | 20 ENGLEWOOD | Unverified | - | - |
| 20-08-410-042-0000 | 5254 S CARPENTER ST | Owned by City - | RS-3 | 20 NEW CITY | Unverified | - | - |
| 20-08-215-007-0000 | 5017 S MAY ST | Owned by City - | RS-3 | 20 NEW CITY | Unverified | - | - |
| 20-08-430-010-0000 | 815 W 54TH PL | Owned by City - | RS-3 | 20 NEW CITY | Unverified | - | - |
| 20-22-222-028-0000 | 6512 S EVANS AVE 5252 S ABERDEEN ST | Owned by City - | RT-4 | 20 WOODLAWN | Partially Verified | - | - |
| 20-08-409-044-0000 | 359 W GARFIELD BLVD | Owned by City - | RS-3 | 20 NEW CITY | Unverified Unverified | - | - |
| 20-16-200-053-0000 20-08-215-037-0000 | | Owned by City - | RT-4 | 20 ENGLEWOOD | | - | - |
| | 5034 S ABERDEEN ST 5716 S WABASH AVE | Owned by City - | RS-3 RT-4 | 20 NEW CITY 20 WASHINGTON PARK | Partially Verified | - | - |
| 20-15-113-024-0000 20-08-215-003-0000 | 5007 S MAY ST | Owned by City - Owned by City - | RS-3 | 20 NEW CITY | Unverified Unverified | - | - |
| 20-16-102-081-0000 | 5642 S LOWE AVE | Owned by City - | RS-3 | 20 ENGLEWOOD | Unverified | | - |
| 20-08-121-047-0000 | 4954 S LOOMIS BLVD | Owned by City - | RT-4 | 20 NEW CITY | Unverified | | - |
| 20-08-422-022-0000 | 817 W 53RD PL | Owned by City - | RS-3 | 20 NEW CITY | Partially Verified | _ | |
| 20-09-324-023-0000 | 744 W 54TH PL | Owned by City - | RS-3 | 20 NEW CITY | Unverified | _ | _ |
| 20-08-214-037-0000 | 5034 S MAY ST | Owned by City - | RS-3 | 20 NEW CITY | Unverified | - | _ |
| 20-08-303-013-0000 | 5121 S BISHOP ST | Owned by City - | RS-3 | 20 NEW CITY | Unverified | - | - |
| 20-15-111-001-0000 | 5830 S WABASH AVE | Owned by City - | RT-4 | 20 WASHINGTON PARK | Partially Verified | - | - |
| 20-08-128-023-0000 | 5008 S ADA ST | Owned by City - | RS-3 | 20 NEW CITY | Unverified | - | - |
| 20-22-205-002-0000 | 639 E 63RD ST | Owned by City - | B3-3 | 20 WOODLAWN | Partially Verified | - | - |
| 20-22-403-001-0000 | 638 E 67TH ST | Owned by City - | RT-4 | 20 WOODLAWN | Partially Verified | - | - |
| 20-16-101-004-0000 | 703 W GARFIELD BLVD | Owned by City - | RT-4 | 20 ENGLEWOOD | Unverified | - | - |
| 20-16-219-017-0000 | 5807 S LA SALLE ST | Owned by City - | RS-3 | 20 ENGLEWOOD | Unverified | - | - |
| 20-08-122-033-0000 | 1340 W 50TH ST | Owned by City - | RT-4 | 20 NEW CITY | Unverified | - | - |
| 20-08-410-033-0000 | 5220 S CARPENTER ST | Owned by City - | RS-3 | 20 NEW CITY | Unverified | - | - |
| 20-08-405-012-0000 | 831 W 51ST ST | Owned by City - | RS-3 | 20 NEW CITY | Unverified | - | - |
| 20-09-112-004-0000 | 5007 S HALSTED ST | Owned by City - | B3-2 | 20 NEW CITY | Unverified | = | - |
| 20-08-214-041-0000 | 5046 S MAY ST | Owned by City - | RS-3 | 20 NEW CITY | Unverified | = | - |
| | 022 W F2DD CT | Owned by City - | RS-3 | 20 NEW CITY | Unverified | | _ |
| 20-08-419-014-0000 | 933 W 53RD ST | O Willed by City | | | | - | |
| 20-08-419-014-0000 20-08-405-009-0000 | 837 W 51ST ST | Owned by City - | RS-3 | 20 NEW CITY | Unverified | - | - |
| 20-08-405-009-0000 20-08-123-029-0000 | 837 W 51ST ST 1236 W 50TH ST | Owned by City - Owned by City - | RS-3 RS-3 | 20 NEW CITY 20 NEW CITY | Unverified | - | - |
| 20-08-405-009-0000 | 837 W 51ST ST 1236 W 50TH ST 6113 S STEWART AVE | Owned by City - | RS-3 | 20 NEW CITY | Unverified Partially Verified | - | - |
| 20-08-405-009-0000 20-08-123-029-0000 20-16-415-006-0000 20-08-125-045-0000 | 837 W 51ST ST 1236 W 50TH ST 6113 S STEWART AVE 1506 W 51ST ST | Owned by City - Owned by City - Owned by City - Owned by City - | RS-3 RS-3 RS-3 B3-2 | 20 NEW CITY 20 NEW CITY 20 ENGLEWOOD 20 NEW CITY | Unverified Partially Verified Unverified | - | - |
| 20-08-405-009-0000 20-08-123-029-0000 20-16-415-006-0000 20-08-125-045-0000 20-08-414-048-0000 | 837 W 51ST ST 1236 W 50TH ST 6113 S STEWART AVE 1506 W 51ST ST 5241 S GREEN ST | Owned by City - | RS-3 RS-3 RS-3 B3-2 RS-3 | 20 NEW CITY 20 NEW CITY 20 ENGLEWOOD 20 NEW CITY 20 NEW CITY | Unverified Partially Verified Unverified Unverified | - | - |
| 20-08-405-009-0000 20-08-123-029-0000 20-16-415-006-0000 20-08-125-045-0000 20-08-414-048-0000 20-22-402-016-0000 | 837 W 51ST ST 1236 W 50TH ST 6113 S STEWART AVE 1506 W 51ST ST 5241 S GREEN ST 6747 S RHODES AVE | Owned by City - | RS-3 RS-3 RS-3 B3-2 RS-3 | 20 NEW CITY 20 NEW CITY 20 ENGLEWOOD 20 NEW CITY 20 NEW CITY 20 WOODLAWN | Unverified Partially Verified Unverified Unverified Unverified | | - |
| 20-08-405-009-0000 20-08-123-029-0000 20-16-415-006-0000 20-08-125-045-0000 20-08-414-048-0000 20-22-402-016-0000 20-22-30-044-0000 | 837 W 51ST ST 1236 W 50TH ST 6113 S STEWART AVE 1506 W 51ST ST 5241 S GREEN ST 6747 S RHODES AVE 6648 S EVANS AVE | Owned by City - | RS-3 RS-3 RS-3 B3-2 RS-3 RS-3 B3-2 | 20 NEW CITY 20 NEW CITY 20 ENGLEWOOD 20 NEW CITY 20 NEW CITY 20 WOODLAWN 20 WOODLAWN | Unverified Partially Verified Unverified Unverified Unverified Unverified Unverified | | - |
| 20-08-405-009-0000 20-08-123-029-0000 20-16-415-006-0000 20-08-125-045-0000 20-08-144-048-0000 20-22-402-016-0000 20-22-30-044-0000 20-22-3109-027-0000 | 837 W 51ST ST 1236 W 50TH ST 6113 S STEWART AVE 1506 W 51ST ST 5241 S GREEN ST 6747 S RHODES AVE 6648 S EVANS AVE 6468 S UNIVERSITY AVE | Owned by City - | RS-3 RS-3 RS-3 B3-2 RS-3 RS-3 B3-2 B1-2 | 20 NEW CITY 20 NEW CITY 20 ENGLEWOOD 20 NEW CITY 20 NEW CITY 20 NEW CITY 20 WOODLAWN 20 WOODLAWN 20 WOODLAWN | Unverified Partially Verified Unverified Unverified Unverified Unverified Unverified Unverified | | - |
| 20-08-405-009-0000 20-08-123-029-0000 20-08-125-06-0000 20-08-125-045-0000 20-08-414-048-0000 20-22-402-016-0000 20-22-230-044-0000 20-23-109-027-0000 20-08-408-030-0000 | 837 W 51ST ST 1236 W 50TH ST 6113 S STEWART AVE 1506 W 51ST ST 5241 S GREEN ST 6747 S RHODES AVE 6648 S EVANS AVE 6648 S UNIVERSITY AVE 5214 S MAY ST | Owned by City | RS-3 RS-3 RS-3 B3-2 RS-3 RS-3 B3-2 B1-2 RS-3 | 20 NEW CITY 20 NEW CITY 20 ENGLEWOOD 20 NEW CITY 20 NEW CITY 20 WOODLAWN 20 WOODLAWN 20 WOODLAWN 20 WOODLAWN 20 NEW CITY | Unverified Partially Verified Unverified Unverified Unverified Unverified Unverified Unverified Unverified | | - |
| 20-08-405-009-0000 20-08-123-029-0000 20-08-125-005-0000 20-08-125-045-0000 20-08-414-048-0000 20-22-422-016-0000 20-22-30-044-0000 20-23-109-027-0000 20-08-408-030-0000 20-16-216-018-0000 | 837 W 51ST ST 1236 W 50TH ST 6113 S STEWART AVE 1506 W 51ST ST 5241 S GREEN ST 6747 S RHODES AVE 6648 S EVANS AVE 6648 S UNIVERSITY AVE 5214 S MAY ST 315 W 58TH ST | Owned by City | RS-3 RS-3 RS-3 B3-2 RS-3 RS-3 B3-2 B1-2 RS-3 RS-3 | 20 NEW CITY 20 NEW CITY 20 ENGLEWOOD 20 NEW CITY 20 NEW CITY 20 WOODLAWN 20 WOODLAWN 20 WOODLAWN 20 NEW CITY 20 NEW CITY 20 ENGLEWOOD | Unverified Partially Verified Unverified Unverified Unverified Unverified Unverified Unverified Unverified | | - |
| 20-08-405-009-0000 20-08-123-029-0000 20-08-125-005-0000 20-08-125-045-0000 20-08-414-048-0000 20-22-402-016-0000 20-22-3109-027-0000 20-08-408-030-0000 20-16-216-018-0000 20-08-422-043-0000 | 837 W 51ST ST 1236 W 50TH ST 6113 S STEWART AVE 1506 W 51ST ST 5241 S GREEN ST 6747 S RHODES AVE 6648 S EVANS AVE 6468 S UNIVERSITY AVE 5214 S MAY ST 315 W 58TH ST 5332 S HALSTED ST | Owned by City | RS-3 RS-3 RS-3 B3-2 RS-3 RS-3 B3-2 B1-2 RS-3 RS-3 C1-2 | 20 NEW CITY 20 NEW CITY 20 ENGLEWOOD 20 NEW CITY 20 NEW CITY 20 NEW CITY 20 WOODLAWN 20 WOODLAWN 20 WOODLAWN 20 NEW CITY 20 ENGLEWOOD 20 NEW CITY | Unverified Partially Verified Unverified | | |
| 20-08-405-009-0000 20-08-123-025-0000 20-08-125-05-0000 20-08-125-045-0000 20-08-125-045-0000 20-02-2402-016-0000 20-02-230-044-0000 20-02-3109-027-0000 20-08-408-030-0000 20-16-216-018-0000 20-08-402-043-0000 20-08-402-043-0000 | 837 W 51ST ST 1236 W 50TH ST 6113 S STEWART AVE 1506 W 51ST ST 5241 S GREEN ST 6747 S RHODES AVE 6648 S EVANS AVE 6468 S UNIVERSITY AVE 5214 S MAY ST 315 W 58TH ST 5352 S HALSTED ST 937 W 51ST PL | Owned by City | RS-3 RS-3 RS-3 B3-2 RS-3 RS-3 B3-2 B1-2 RS-3 RS-3 C1-2 RS-3 | 20 NEW CITY 20 NEW CITY 20 ENGLEWOOD 20 NEW CITY 20 NEW CITY 20 WOODLAWN 20 WOODLAWN 20 WOODLAWN 20 NEW CITY 20 ENGLEWOOD 20 NEW CITY 20 NEW CITY 20 NEW CITY 20 NEW CITY | Unverified Partially Verified Unverified Unverified Unverified Unverified Unverified Unverified Unverified Unverified Unverified Partially Verified Partially Verified | | |
| 20-08-405-009-0000 20-08-123-029-0000 20-08-125-045-0000 20-08-125-045-0000 20-08-414-048-0000 20-22-422-016-0000 20-22-3109-027-0000 20-23-109-027-0000 20-08-408-030-0000 20-16-216-018-0000 20-08-408-014-0000 20-08-408-014-0000 20-08-408-014-0000 20-08-408-014-0000 20-08-316-025-0000 | 837 W 51ST ST 1236 W 50TH ST 6113 S STEWART AVE 1506 W 51ST ST 5241 S GREEN ST 6747 S RHODES AVE 6648 S EVANS AVE 6648 S UNIVERSITY AVE 5214 S MAY ST 315 W 58TH ST 5352 S HALSTED ST 937 W 51ST PL 5308 S EMERALD AVE | Owned by City | RS-3 RS-3 RS-3 B3-2 RS-3 RS-3 B3-2 B1-2 RS-3 C1-2 RS-3 RS-3 | 20 NEW CITY 20 NEW CITY 20 ENGLEWOOD 20 NEW CITY 20 NODOLAWN 20 WOODLAWN 20 WOODLAWN 20 NEW CITY 20 NEW CITY 20 ENGLEWOOD 20 NEW CITY 20 NEW CITY 20 NEW CITY 20 NEW CITY | Unverified Partially Verified Unverified | | |
| 20-08-405-009-0000 20-08-123-029-0000 20-08-125-045-0000 20-08-1125-045-0000 20-08-414-048-0000 20-22-2402-016-0000 20-23-109-027-0000 20-08-408-030-0000 20-08-408-030-0000 20-08-408-030-0000 20-08-408-014-0000 20-08-408-014-0000 20-08-408-014-0000 20-08-408-014-0000 20-08-408-040000 | 837 W 51ST ST 1236 W 50TH ST 6113 S STEWART AVE 1506 W 51ST ST 5241 S GREEN ST 6747 S RHODES AVE 6648 S EVANS AVE 6468 S UNIVERSITY AVE 5214 S MAY ST 315 W 58TH ST 5352 S HALSTED ST 937 W 51ST PL 5338 S EMERALD AVE 939 W 51ST ST | Owned by City | RS-3 RS-3 RS-3 B3-2 RS-3 RS-3 B3-2 B1-2 RS-3 RS-3 C1-2 RS-3 RS-3 RS-3 | 20 NEW CITY 20 NEW CITY 20 ENGLEWOOD 20 NEW CITY 20 NEW CITY 20 WOODLAWN 20 WOODLAWN 20 WOODLAWN 20 NEW CITY 20 ENGLEWOOD 20 NEW CITY | Unverified Partially Verified Unverified | | |
| 20-08-405-009-0000 20-08-123-025-0000 20-08-125-045-0000 20-08-125-045-0000 20-08-125-045-0000 20-02-2402-016-0000 20-02-230-044-0000 20-02-3109-027-0000 20-08-408-030-0000 20-16-216-018-0000 20-08-402-043-0000 20-08-402-043-0000 20-08-425-043-0000 20-08-425-043-0000 20-08-425-043-0000 | 837 W 51ST ST 1236 W 50TH ST 6113 S STEWART AVE 1506 W 51ST ST 5241 S GREEN ST 6747 S RHODES AVE 6648 S EVANS AVE 6468 S UNIVERSITY AVE 5214 S MAY ST 315 W 58TH ST 5352 S HALSTED ST 937 W 51ST PL 5308 S EMERALD AVE 939 W 51ST ST 5406 S CARPENTER ST | Owned by City | RS-3 RS-3 RS-3 B3-2 RS-3 RS-3 B3-2 B1-2 RS-3 C1-2 RS-3 RS-3 RS-3 RS-3 | 20 NEW CITY 20 NEW CITY 20 ENGLEWOOD 20 NEW CITY 20 NEW CITY 20 WOODLAWN 20 WOODLAWN 20 WOODLAWN 20 NEW CITY 20 ENGLEWOOD 20 NEW CITY | Unverified Partially Verified Unverified Vnverified Unverified Unverified Unverified Unverified Unverified Unverified | | |
| 20-08-405-009-0000 20-08-123-029-0000 20-08-125-045-0000 20-08-125-045-0000 20-08-414-048-0000 20-22-422-016-0000 20-23-109-027-0000 20-23-109-027-0000 20-08-408-0000 20-08-408-0000 20-08-408-0000 20-08-408-0000 20-08-408-0000 20-08-408-0000 20-08-408-0000 20-08-408-0000 20-08-408-00000 20-08-408-00000 20-08-418-005-0000 20-08-418-005-0000 | 837 W 51ST ST 1236 W 50TH ST 6113 S STEWART AVE 1506 W 51ST ST 5241 S GREEN ST 6747 S RHODES AVE 6648 S EVANS AVE 6648 S EVANS AVE 5214 S MAY ST 315 W 58TH ST 3532 S HALSTED ST 937 W 51ST PL 5308 S EMERALD AVE 939 W 51ST ST 840 W 53RD ST | Owned by City | RS-3 RS-3 RS-3 B3-2 RS-3 RS-3 B3-2 B1-2 RS-3 RS-3 C1-2 RS-3 RS-3 RS-3 RS-3 | 20 NEW CITY 20 NEW CITY 20 ENGLEWOOD 20 NEW CITY 20 NODOLAWN 20 WOODLAWN 20 WOODLAWN 20 NEW CITY 20 ENGLEWOOD 20 NEW CITY 20 ENGLEWOOD 20 NEW CITY | Unverified Partially Verified Unverified | | - |
| 20-08-405-009-0000 20-08-123-029-0000 20-08-125-045-0000 20-08-125-045-0000 20-08-414-048-0000 20-22-230-044-0000 20-22-230-044-0000 20-23-109-027-0000 20-08-408-030-0000 20-08-408-030-0000 20-08-408-014-0000 20-08-408-014-0000 20-08-408-014-0000 20-08-408-0000 20-08-408-0000 20-08-408-0000 20-08-408-0000 20-08-408-00000 20-08-408-00000 20-08-408-00000 20-08-408-00000 | 837 W 51ST ST 1236 W 50TH ST 6113 S STEWART AVE 1506 W 51ST ST 5241 S GREEN ST 6747 S RHODES AVE 6648 S EVANS AVE 6648 S UNIVERSITY AVE 5214 S MAY ST 315 W 58TH ST 5352 S HALSTED ST 937 W 51ST PL 5308 S EMERALD AVE 939 W 51ST ST 5406 S CARPENTER ST 840 W 53RD ST 815 W 51ST ST | Owned by City | RS-3 RS-3 RS-3 RS-3 RS-3 RS-3 RS-3 C1-2 RS-3 RS-3 RS-3 RS-3 RS-3 RS-3 RS-3 RS-3 | 20 NEW CITY 20 NEW CITY 20 NEW CITY 20 ENGLEWOOD 20 NEW CITY 20 NEW CITY 20 WOODLAWN 20 WOODLAWN 20 WOODLAWN 20 NEW CITY 20 ENGLEWOOD 20 NEW CITY | Unverified Partially Verified Unverified | | |
| 20-08-405-009-0000 20-08-123-025-0000 20-08-125-045-0000 20-08-125-045-0000 20-08-125-045-0000 20-02-2402-016-0000 20-02-230-044-0000 20-02-230-044-0000 20-08-408-030-0000 20-16-216-018-0000 20-08-402-043-0000 20-08-402-043-0000 20-08-425-045-0000 20-08-445-018-0000 20-08-446-018-0000 20-08-446-018-0000 20-08-414-057-0000 20-08-415-018-0000 20-08-405-018-0000 | 837 W 51ST ST 1236 W 50TH ST 6113 S STEWART AVE 1506 W 51ST ST 5241 S GREEN ST 6747 S RHODES AVE 6648 S EVANS AVE 6468 S EVANS AVE 5214 S MAY ST 315 W 58TH ST 5352 S HALSTED ST 937 W 51ST PL 5308 S EMERALD AVE 939 W 51ST ST 5406 S CARPENTER ST 840 W 53RD ST 815 W 51ST ST 5149 S EMERALD AVE | Owned by City | RS-3 RS-3 RS-3 RS-3 RS-3 RS-3 RS-3 RS-3 | 20 NEW CITY 20 NEW CITY 20 ENGLEWOOD 20 NEW CITY 20 NEW CITY 20 WOODLAWN 20 WOODLAWN 20 WOODLAWN 20 NEW CITY 20 ENGLEWOOD 20 NEW CITY | Unverified Partially Verified Unverified | | - |
| 20-08-405-009-0000 20-08-123-029-0000 20-08-125-045-0000 20-08-125-045-0000 20-08-414-048-0000 20-28-420-116-0000 20-22-422-016-0000 20-23-109-027-0000 20-08-408-0000 20-16-216-018-0000 20-08-408-0010 20-08-408-0010 20-08-408-0000 20-08-408-0000 20-08-408-0000 20-08-408-0000 20-08-408-0000 20-08-408-0000 20-08-408-0010 20-08-408-0010 20-08-408-018-0000 20-08-408-018-0000 20-09-316-018-0000 20-09-316-018-0000 20-09-316-018-0000 | 837 W 51ST ST 1236 W 50TH ST 6113 S STEWART AVE 1506 W 51ST ST 5241 S GREEN ST 6747 S RHODES AVE 6648 S EVANS AVE 6648 S EVANS AVE 6468 S UNIVERSITY AVE 5214 S MAY ST 315 W 58TH ST 352 S HALSTED ST 937 W 51ST 51 5308 S EMERALD AVE 939 W 51ST ST 840 W 53RD ST 815 W 53RD ST 815 W 53RD ST 815 W 51ST ST 840 W 53RD ST | Owned by City | RS-3 RS-3 RS-3 RS-3 RS-3 RS-3 RS-3 C1-2 RS-3 RS-3 RS-3 RS-3 RS-3 RS-3 RS-3 RS-3 | 20 NEW CITY 20 NEW CITY 20 NEW CITY 20 ENGLEWOOD 20 NEW CITY 20 NEW CITY 20 WOODLAWN 20 WOODLAWN 20 WOODLAWN 20 NEW CITY 20 ENGLEWOOD 20 NEW CITY | Unverified Partially Verified Unverified | | - |
| 20-08-405-009-0000 20-08-123-029-0000 20-08-125-045-0000 20-08-125-045-0000 20-08-414-048-0000 20-22-422-016-0000 20-23-109-027-0000 20-23-109-027-0000 20-08-408-030-0000 20-08-425-024-0000 20-08-406-014-0000 20-08-404-009-0000 20-08-405-018-0000 20-08-405-018-0000 20-08-405-018-0000 20-08-405-018-0000 20-08-405-018-0000 20-08-405-018-0000 20-09-311-017-0000 20-09-311-017-0000 20-09-311-028-0000 20-09-311-028-0000 | 837 W 51ST ST 1236 W 50TH ST 6113 S STEWART AVE 1506 W 51ST ST 5241 S GREEN ST 6747 S RHODES AVE 6648 S EVANS AVE 6648 S EVANS AVE 6648 S EVANS AVE 5214 S MAY ST 315 W 58TH ST 3532 S HALSTED ST 937 W 51ST PL 5308 S EMERALD AVE 939 W 51ST ST 5406 S CARPENTER ST 840 W 53RD ST 815 W 51ST ST 5149 S EMERALD AVE 5316 S EMERALD AVE 6429 S EVANS AVE | Owned by City | RS-3 RS-3 RS-3 RS-3 RS-3 RS-3 C1-2 RS-3 C1-2 RS-3 RT-4 RS-3 RT-4 RS-3 RS-3 RS-3 RS-3 RS-3 RS-3 RS-3 RS-3 | 20 NEW CITY 20 NEW CITY 20 NEW CITY 20 ENGLEWOOD 20 NEW CITY 20 NEW CITY 20 WOODLAWN 20 WOODLAWN 20 NEW CITY | Unverified Partially Verified Unverified Partially Verified Partially Verified | | - |
| 20-08-405-009-0000 20-08-123-029-0000 20-08-125-045-0000 20-08-125-045-0000 20-08-414-048-0000 20-28-420-116-0000 20-22-422-016-0000 20-23-109-027-0000 20-08-408-0000 20-16-216-018-0000 20-08-408-0010 20-08-408-0010 20-08-408-0000 20-08-408-0000 20-08-408-0000 20-08-408-0000 20-08-408-0000 20-08-408-0000 20-08-408-0010 20-08-408-0010 20-08-408-018-0000 20-08-408-018-0000 20-09-316-018-0000 20-09-316-018-0000 20-09-316-018-0000 | 837 W 51ST ST 1236 W 50TH ST 6113 S STEWART AVE 1506 W 51ST ST 5241 S GREEN ST 6747 S RHODES AVE 6648 S EVANS AVE 6648 S EVANS AVE 6468 S UNIVERSITY AVE 5214 S MAY ST 315 W 58TH ST 352 S HALSTED ST 937 W 51ST 51 5308 S EMERALD AVE 939 W 51ST ST 840 W 53RD ST 815 W 53RD ST 815 W 53RD ST 815 W 51ST ST 840 W 53RD ST | Owned by City | RS-3 RS-3 RS-3 RS-3 RS-3 RS-3 RS-3 C1-2 RS-3 RS-3 RS-3 RS-3 RS-3 RS-3 RS-3 RS-3 | 20 NEW CITY 20 NEW CITY 20 NEW CITY 20 ENGLEWOOD 20 NEW CITY 20 NEW CITY 20 WOODLAWN 20 WOODLAWN 20 WOODLAWN 20 NEW CITY 20 ENGLEWOOD 20 NEW CITY | Unverified Partially Verified Unverified | | - |
| 20-08-405-009-0000 20-08-123-029-0000 20-08-125-045-0000 20-08-125-045-0000 20-08-414-048-0000 20-28-420-16-6-0000 20-22-422-016-0000 20-22-30-044-0000 20-23-109-027-0000 20-08-408-030-0000 20-08-422-043-0000 20-08-408-014-0000 20-09-316-025-0000 20-08-405-0000 20-08-405-010-0000 20-08-405-010-0000 20-08-405-010-0000 20-08-410-107-0000 20-09-316-028-0000 20-09-316-028-0000 20-09-310-020-0000 20-09-310-020-0000 20-09-310-022-00000 20-09-310-022-00000 20-09-310-022-00000 20-09-310-022-00000 | 837 W 51ST ST 1236 W 50TH ST 6113 S STEWART AVE 1506 W 51ST ST 5241 S GREEN ST 6747 S RHODES AVE 6648 S EVANS AVE 6648 S EVANS AVE 5745 S W 58TH ST 315 W 58TH ST 315 W 58TH ST 3532 S HALSTED ST 937 W 51ST 51 5308 S EMERALD AVE 939 W 51ST ST 840 W 53RD ST 815 W 53RD ST 815 W 51ST ST 840 W 53RD ST 815 W 51ST ST 549 S EMERALD AVE 5316 S HALSTED ST | Owned by City | RS-3 RS-3 RS-3 RS-3 RS-3 RS-3 RS-3 C1-2 RS-3 RS-3 RS-3 RS-3 RS-3 RS-3 RS-3 RS-3 | 20 NEW CITY 20 NEW CITY 20 ENGLEWOOD 20 NEW CITY 20 NEW CITY 20 NEW CITY 20 WOODLAWN 20 WOODLAWN 20 WOODLAWN 20 NEW CITY 20 ENGLEWOOD 20 NEW CITY | Unverified Partially Verified Unverified Partially Verified | | - |
| 20-08-405-009-0000 20-08-123-025-0000 20-08-123-005-0000 20-08-125-045-0000 20-08-125-045-0000 20-08-140-048-0000 20-22-230-044-0000 20-22-230-044-0000 20-16-216-018-0000 20-08-408-030-0000 20-08-402-043-0000 20-08-422-043-0000 20-08-425-025-0000 20-08-414-057-0000 20-08-414-057-0000 20-08-415-025-0000 20-08-316-028-0000 20-08-316-028-0000 20-08-316-028-0000 20-09-316-028-0000 20-09-316-028-0000 20-09-316-028-0000 20-09-316-028-0000 20-09-316-028-0000 | 837 W 51ST ST 1236 W 50TH ST 6113 S STEWART AVE 1506 W 51ST ST 5241 S GREEN ST 6747 S RHODES AVE 6648 S EVANS AVE 6468 S UNIVERSITY AVE 5214 S MAY ST 315 W 58TH ST 5352 S HALSTED ST 937 W 51ST PL 5308 S EMERALD AVE 939 W 51ST ST 5406 S CARPENTER ST 840 W 53RD ST 815 W 51ST ST 5149 S EMERALD AVE 9316 S EMERALD AVE 9429 S EVANS AVE 5102 S UNION AVE | Owned by City | RS-3 RS-3 RS-3 RS-3 RS-3 RS-3 RS-3 RS-3 | 20 NEW CITY 20 NEW CITY 20 ENGLEWOOD 20 NEW CITY 20 NEW CITY 20 WOODLAWN 20 WOODLAWN 20 WOODLAWN 20 NEW CITY 20 ENGLEWOOD 20 NEW CITY | Unverified Partially Verified Unverified | | |
| 20-08-405-009-0000 20-08-123-022-0000 20-08-125-045-0000 20-08-125-045-0000 20-08-141-048-0000 20-22-402-016-0000 20-22-30-044-0000 20-22-30-044-0000 20-16-216-018-0000 20-16-216-018-0000 20-08-408-030-0000 20-08-406-014-0000 20-09-316-025-0000 20-08-414-057-0000 20-08-414-057-0000 20-09-301-017-0000 20-09-301-017-0000 20-09-301-017-0000 20-09-301-017-0000 20-09-301-017-0000 20-09-301-017-0000 20-09-301-017-0000 20-09-301-017-0000 20-09-301-017-0000 20-09-301-017-0000 20-09-301-017-0000 20-09-301-017-0000 | 837 W 51ST ST 1236 W 50TH ST 6113 S STEWART AVE 1506 W 51ST ST 5241 S GREEN ST 6747 S RHODES AVE 6648 S EVANS AVE 6648 S EVANS AVE 6648 S EVANS AVE 5214 S MAY ST 315 W 58TH ST 3532 S HALSTED ST 937 W 51ST PL 5308 S EMERALD AVE 939 W 51ST ST 5406 S CARPENTER ST 840 W 53RD ST 815 W 53RD ST 5149 S EMERALD AVE 5212 S EMERALD AVE 522 S EMERALD AVE 523 S EMERALD AVE 523 S EMERALD AVE 524 S EMERALD AVE 525 S EMERALD AVE 525 S EMERALD AVE 525 S EMERALD AVE 525 S UNION AVE 5102 S UNION AVE 5516 S HALSTED ST 857 W 49TH PL | Owned by City | RS-3 RS-3 RS-3 RS-3 RS-3 RS-3 RS-3 RS-3 | 20 NEW CITY 20 NEW CITY 20 ENGLEWOOD 20 NEW CITY 20 NEW CITY 20 NEW CITY 20 WOODLAWN 20 WOODLAWN 20 WOODLAWN 20 WOODLAWN 20 NEW CITY 20 ENGLEWOOD 20 NEW CITY 20 WOODLAWN 20 NEW CITY 20 ENGLEWOOD 20 NEW CITY | Unverified Partially Verified Unverified Partially Verified Unverified Unverified | | - |
| 20-08-405-009-0000 20-08-123-025-0000 20-08-125-045-0000 20-08-125-045-0000 20-08-125-045-0000 20-08-126-045-0000 20-22-220-046-0000 20-22-230-044-0000 20-23-109-027-0000 20-08-408-030-0000 20-08-422-043-0000 20-08-422-043-0000 20-08-425-025-0000 20-08-405-018-0000 20-08-414-057-0000 20-09-316-028-0000 20-09-316-028-0000 20-09-316-028-0000 20-09-316-028-0000 20-09-316-028-0000 20-09-316-028-0000 20-09-316-028-0000 20-09-316-028-0000 20-09-316-028-0000 20-09-316-028-0000 20-08-213-001-0000 20-08-213-001-0000 20-08-213-001-0000 | 837 W 51ST ST 1236 W 50TH ST 6113 S STEWART AVE 1506 W 51ST ST 5241 S GREEN ST 6747 S RHODES AVE 6648 S EVANS AVE 6468 S EVANS AVE 5468 S EVANS AVE 5512 S HALSTED ST 937 W 51ST PL 5308 S EMERALD AVE 939 W 51ST ST 5406 S CARPENTER ST 840 W 53RD ST 815 W 51ST ST 5149 S EMERALD AVE 949 S EMERALD AVE 9516 S HALSTED ST 9510 NION AVE 9516 S HALSTED ST 957 W 49TH PL 957 W 57TH ST | Owned by City | RS-3 RS-3 RS-3 RS-3 RS-3 RS-3 RS-3 RS-3 | 20 NEW CITY 20 NEW CITY 20 ENGLEWOOD 20 NEW CITY 20 NEW CITY 20 WOODLAWN 20 WOODLAWN 20 WOODLAWN 20 NEW CITY 20 ENGLEWOOD 20 NEW CITY | Unverified Partially Verified Unverified Partially Verified Partially Verified Unverified | | - |
| 20-08-405-009-0000 20-08-123-029-0000 20-08-125-045-0000 20-08-125-045-0000 20-08-414-048-0000 20-28-420-116-0000 20-22-422-016-0000 20-23-109-027-0000 20-23-109-027-0000 20-08-408-0000 20-08-408-0000 20-08-408-0010-0000 20-08-408-0000 20-08-408-0000 20-08-408-0010-0000 20-08-408-0010-0000 20-08-408-0010-0000 20-08-408-018-0000 20-08-410-010-0000 20-09-310-028-0000 20-09-310-028-0000 20-09-310-028-0000 20-09-310-022-0000 20-09-310-022-0000 20-09-310-022-0000 20-09-310-022-0000 20-09-310-022-0000 20-09-310-022-0000 20-09-310-020-0000 20-09-310-020-0000 20-09-310-020-0000 20-08-213-001-00000 20-08-213-001-00000 20-08-213-001-00000 20-08-213-001-00000 | 837 W 51ST ST 1236 W 50TH ST 6113 S STEWART AVE 1506 W 51ST ST 5241 S GREEN ST 6747 S RHODES AVE 6648 S EVANS AVE 6648 S EVANS AVE 6468 S UNIVERSITY AVE 5214 S MAY ST 315 W 58TH ST 315 W 58TH ST 5352 S HALSTED ST 937 W 51ST 51 5308 S EMERALD AVE 939 W 51ST ST 840 W 53RD ST 815 W 51ST ST 840 W 53RD ST 815 W 51ST ST 1549 S EMERALD AVE 5316 S EMERALD AVE 5316 S EMERALD AVE 5316 S EMERALD AVE 5316 S HALSTED ST 537 W 49TH PL 820 W 50TH ST 5404 S LAFLIN ST | Owned by City | RS-3 RS-3 RS-3 RS-3 RS-3 RS-3 RS-3 C1-2 RS-3 RS-3 RS-3 RS-3 RS-3 RS-3 RS-3 RS-3 | 20 NEW CITY 20 NEW CITY 20 NEW CITY 20 ENGLEWOOD 20 NEW CITY 20 NEW CITY 20 WOODLAWN 20 WOODLAWN 20 WOODLAWN 20 NEW CITY 20 ENGLEWOOD 20 NEW CITY | Unverified Partially Verified Unverified Partially Verified Unverified Unverified Unverified Partially Verified Unverified Partially Verified Unverified | | - |
| 20-08-405-009-0000 20-08-123-022-0000 20-08-125-045-0000 20-08-125-045-0000 20-08-125-045-0000 20-02-2402-016-0000 20-02-2402-016-0000 20-02-230-044-0000 20-02-230-044-0000 20-08-408-030-0000 20-16-216-018-0000 20-08-406-014-0000 20-09-316-025-0000 20-08-414-057-0000 20-08-414-057-0000 20-08-416-018-0000 20-09-301-017-0000 20-09-301-017-0000 20-09-301-017-0000 20-09-301-017-0000 20-09-301-017-0000 20-09-316-028-0000 20-09-316-028-0000 20-08-213-001-0000 20-08-213-001-0000 20-08-213-001-0000 20-08-213-001-0000 20-08-213-001-0000 20-08-213-001-0000 20-08-213-001-0000 20-08-213-001-0000 20-08-213-001-0000 20-08-317-021-0000 | 837 W 51ST ST 1236 W 50TH ST 6113 S STEWART AVE 1506 W 51ST ST 5241 S GREEN ST 6747 S RHODES AVE 6648 S EVANS AVE 6648 S EVANS AVE 6648 S UNIVERSITY AVE 5214 S MAY ST 315 W 58TH ST 335 S HALSTED ST 937 W 51ST PL 5308 S EMERALD AVE 939 W 51ST ST 5406 S CARPENTER ST 840 W 53RD ST 815 W 53RD ST 5149 S EMERALD AVE 5316 S HALSTED ST 517 S S S S S S S S S S S S S S S S S S S | Owned by City | RS-3 RS-3 RS-3 RS-3 RS-3 RS-3 RS-3 RS-3 | 20 NEW CITY 20 NEW CITY 20 NEW CITY 20 ENGLEWOOD 20 NEW CITY 20 NEW CITY 20 WOODLAWN 20 WOODLAWN 20 WOODLAWN 20 WOODLAWN 20 NEW CITY 20 ENGLEWOOD 20 NEW CITY | Unverified Partially Verified Unverified Partially Verified Unverified Partially Verified Unverified Unverified Unverified Unverified | | - |
| 20-08-405-009-0000 20-08-123-025-0000 20-08-125-045-0000 20-08-125-045-0000 20-08-125-045-0000 20-08-125-045-0000 20-28-13-046-0000 20-22-330-044-0000 20-23-109-027-0000 20-08-408-030-0000 20-08-422-043-0000 20-08-422-043-0000 20-08-425-025-0000 20-08-445-025-0000 20-08-445-018-0000 20-08-414-057-0000 20-08-415-018-0000 20-09-316-028-0000 20-09-316-028-0000 20-08-213-031-032-0000 20-08-213-031-032-0000 20-08-213-034-0000 20-08-213-034-0000 20-08-213-034-0000 20-08-213-034-0000 20-08-213-034-0000 20-08-317-021-0000 20-08-317-021-0000 20-08-318-035-0000 20-08-318-035-0000 20-08-318-035-0000 20-08-318-035-0000 20-08-318-035-0000 20-08-318-035-0000 | 837 W 51ST ST 1236 W 50TH ST 6113 S STEWART AVE 1506 W 51ST ST 5241 S GREEN ST 6747 S RHODES AVE 6648 S EVANS AVE 6648 S EVANS AVE 6468 S UNIVERSITY AVE 5214 S MAY ST 315 W 58TH ST 5352 S HALSTED ST 937 W 51ST PL 5308 S EMERALD AVE 939 W 51ST ST 5406 S CARPENTER ST 840 W 53RD ST 815 W 51ST ST 5149 S EMERALD AVE 516 S HALSTED ST 519 S EVANS AVE 5102 S UNION AVE 5516 S HALSTED ST 857 W 49TH PL 820 W 50TH ST 5404 S LAFLIN ST 5411 S CARPENTER ST 5424 S LAFLIN ST 5311 S CARPENTER ST 5311 S CARPENTER ST 5311 S CARPENTER ST | Owned by City | RS-3 RS-3 RS-3 RS-3 RS-3 RS-3 RS-3 RS-3 | 20 NEW CITY 20 NEW CITY 20 ENGLEWOOD 20 NEW CITY 20 NEW CITY 20 WOODLAWN 20 WOODLAWN 20 WOODLAWN 20 NEW CITY 20 ENGLEWOOD 20 NEW CITY | Unverified Partially Verified Unverified Partially Verified Unverified Unverified Unverified Unverified Unverified Unverified | | - |
| 20-08-405-009-0000 20-08-123-029-0000 20-08-125-045-0000 20-08-125-045-0000 20-08-414-048-0000 20-28-420-16-6-0000 20-22-422-016-0000 20-22-30-044-0000 20-23-109-027-0000 20-08-408-0000 20-08-408-0000 20-08-408-0010-0000 20-08-408-0010-0000 20-08-408-009-0000 20-08-408-0010-0000 20-08-408-0010-0000 20-08-408-0010-0000 20-08-408-0000 20-08-418-005-0000 20-08-213-001-0000 20-08-213-001-0000 20-08-213-001-0000 20-08-313-001-0000 20-08-313-001-0000 20-08-313-001-0000 20-08-313-001-0000 20-08-313-001-0000 20-08-313-001-0000 20-08-313-001-0000 20-08-313-001-0000 20-08-313-001-0000 20-08-313-001-0000 20-08-313-001-0000 20-08-313-001-0000 20-08-313-001-0000 20-08-313-001-0000 20-08-313-001-0000 20-08-313-001-0000 20-08-313-001-0000 20-08-313-001-0000 20-08-313-00000 20-08-314-002-0000 | 837 W 51ST ST 1236 W 50TH ST 1236 W 50TH ST 1236 W 50TH ST 1236 W 51ST ST 5241 S GREEN ST 5747 S RHODES AVE 6648 S EVANS AVE 6468 S UNIVERSITY AVE 5214 S MAY ST 315 W 58TH ST 5352 S HALSTED ST 937 W 51ST PL 5308 S EMERALD AVE 939 W 51ST ST 5406 S CARPENTER ST 840 W 53RD ST 815 W 51ST ST 5149 S EMERALD AVE 516 S EMERALD AVE 517 W 49TH PL 820 W 50TH ST 5404 S LAFLIN ST 5311 S CARPENTER ST 5404 S LAFLIN ST 5311 S CARPENTER ST 5404 S LAFLIN ST 5311 S CARPENTER ST 5404 S LAFLIN ST 5313 S THROOP ST 5555 W GARFIELD BLVD 5500 S ABERDEEN ST | Owned by City | RS-3 RS-3 RS-3 RS-3 RS-3 RS-3 RS-3 RS-3 | 20 NEW CITY 20 NEW CITY 20 NEW CITY 20 ENGLEWOOD 20 NEW CITY 20 NEW CITY 20 WOODLAWN 20 WOODLAWN 20 WOODLAWN 20 NEW CITY 20 ENGLEWOOD 20 NEW CITY | Unverified Partially Verified Unverified Partially Verified Unverified Partially Verified Unverified Partially Verified Unverified Partially Verified Unverified | | - |
| 20-08-405-009-0000 20-08-123-029-0000 20-08-123-005-0000 20-08-125-045-0000 20-08-414-048-0000 20-28-420-16-6-0000 20-22-422-016-00000 20-23-109-027-0000 20-23-109-027-0000 20-08-408-0000 20-08-408-0000 20-08-408-0000 20-08-408-0000 20-08-408-0000 20-08-408-0010-0000 20-08-408-0010-0000 20-08-408-0010-0000 20-08-408-0000 20-08-418-005-0000 20-08-213-0010-0000 20-08-213-001-0000 20-08-213-001-0000 20-08-316-028-0000 20-08-316-028-0000 20-08-318-00000 20-08-318-0010-0000 20-08-318-0010-0000 20-08-318-005-00000 20-08-318-005-00000 20-08-318-005-00000 20-08-318-005-00000 20-08-318-005-00000 20-08-318-005-00000 20-08-318-005-00000 20-08-318-005-00000 20-08-318-005-00000 20-08-318-005-00000 20-08-318-005-00000 20-08-318-005-00000 20-08-318-005-00000 20-08-318-005-00000 20-08-318-005-00000 20-08-418-005-00000 20-08-418-005-00000 20-08-418-005-00000 20-08-418-005-00000 20-08-418-005-00000 | 837 W 51ST ST 1236 W 50TH ST 6113 S STEWART AVE 1506 W 51ST ST 5241 S GREEN ST 6747 S RHODES AVE 6648 S EVANS AVE 6648 S EVANS AVE 6648 S EVANS AVE 5214 S MAY ST 315 W 58TH ST 315 W 58TH ST 315 W 51ST PL 5308 S EMERALD AVE 939 W 51ST ST 5406 S CARPENTER ST 840 W 53RD ST 815 W 51ST ST 5149 S EMERALD AVE 5212 S UNION AVE 5102 S UNION AVE 5102 S UNION AVE 5103 S EMERALD ST 857 W 49TH PL 820 W 50TH ST 5311 S CARPENTER ST 5321 S CARPENTER ST 5321 S EMERALD AVE 6429 S EVANS AVE 5102 S UNION AVE 5103 EMERALD ST 5115 S HALSTEO ST 857 W 49TH PL 820 W 50TH ST 5311 S CARPENTER ST 5322 S EMERALD AVE 4803 S THROOP ST 655 W GARFIELD BLVD 5200 S ABERDEEN ST 5719 S LAFAYETTE AVE | Owned by City | RS-3 RS-3 RS-3 RS-3 RS-3 RS-3 RS-3 RS-3 | 20 NEW CITY 20 NEW CITY 20 ENGLEWOOD 20 NEW CITY 20 NEW CITY 20 NEW CITY 20 WOODLAWN 20 WOODLAWN 20 WOODLAWN 20 NEW CITY 20 ENGLEWOOD 20 NEW CITY 20 N | Unverified Partially Verified Unverified Partially Verified Unverified | | - |
| 20-08-405-009-0000 20-08-123-029-0000 20-08-125-045-0000 20-08-125-045-0000 20-08-125-045-0000 20-02-240-2016-0000 20-22-230-044-0000 20-22-230-044-0000 20-16-216-018-0000 20-16-216-018-0000 20-08-402-043-0000 20-08-402-043-0000 20-08-414-052-0000 20-08-414-057-0000 20-08-415-051-0000 20-09-316-025-0000 20-09-316-025-0000 20-09-316-025-0000 20-09-316-025-0000 20-09-316-025-0000 20-09-316-028-0000 20-09-316-028-0000 20-09-316-028-0000 20-09-316-028-0000 20-09-316-028-0000 20-08-131-301-0000 20-08-131-301-0000 20-08-131-301-0000 20-08-131-0000 20-08-131-0000 20-08-114-002-0000 20-08-114-002-0000 20-08-114-002-0000 20-16-102-006-0000 20-08-1215-006-0000 20-08-1215-006-0000 20-08-1215-006-0000 20-08-1215-006-0000 20-08-1215-006-0000 20-08-1215-006-0000 | 837 W 51ST ST 1236 W 50TH ST 6113 S STEWART AVE 1506 W 51ST ST 5241 S GREEN ST 6747 S RHODES AVE 6648 S EVANS AVE 6648 S EVANS AVE 6468 S UNIVERSITY AVE 5214 S MAY ST 315 W 58TH ST 335 S HALSTED ST 937 W 51ST PL 5308 S EMERALD AVE 939 W 51ST ST 5406 S CARPENTER ST 840 W 53RD ST 815 W 53RD ST 5149 S EMERALD AVE 5316 S TAPPENTER ST 5311 S CARPENTER ST 5321 S EMERALD AVE 4803 S THROOP ST 655 W GARRIELD BLVD 5200 S ABERDEEN ST 5719 S LAFAYETTE AVE 642 W GARRIELD BLVD | Owned by City | RS-3 RS-3 RS-3 RS-3 RS-3 RS-3 RS-3 RS-3 | 20 NEW CITY 20 NEW CITY 20 NEW CITY 20 ENGLEWOOD 20 NEW CITY 20 NEW CITY 20 WOODLAWN 20 WOODLAWN 20 WOODLAWN 20 WOODLAWN 20 NEW CITY 20 ENGLEWOOD 20 NEW CITY | Unverified Partially Verified Unverified Partially Verified Unverified | | - |
| 20-08-405-009-0000 20-08-123-029-0000 20-08-125-045-0000 20-08-125-045-0000 20-08-414-048-0000 20-28-410-016-0000 20-22-22-016-0000 20-22-230-044-0000 20-23-109-027-0000 20-16-216-018-0000 20-08-422-043-0000 20-08-422-043-0000 20-08-422-043-0000 20-08-425-00000 20-08-414-057-0000 20-08-415-018-0000 20-09-316-025-0000 20-08-131-017-0000 20-09-316-028-0000 20-08-213-031-0000 20-08-213-031-0000 20-08-213-031-0000 20-08-213-031-0000 20-08-213-031-0000 20-08-213-031-0000 20-08-213-031-0000 20-08-213-031-0000 20-08-213-031-0000 20-08-213-031-0000 20-08-213-031-0000 20-08-213-031-0000 20-08-213-031-0000 20-08-213-031-0000 20-08-213-031-0000 20-08-213-031-0000 20-08-213-031-0000 20-08-213-031-0000 20-08-213-031-0000 20-08-213-031-0000 20-08-213-031-0000 20-08-213-031-0000 20-08-213-0010000 20-08-213-0010000 20-08-213-0010000 20-08-213-0010000 20-08-213-0010000 20-08-213-0010000 20-08-213-0010000 20-08-213-0010000 | 837 W 51ST ST 1236 W 50TH ST 6113 S STEWART AVE 1506 W 51ST ST 5241 S GREEN ST 6747 S RHODES AVE 6648 S EVANS AVE 6648 S EVANS AVE 6468 S UNIVERSITY AVE 5214 S MAY ST 315 W 58TH ST 5352 S HALSTED ST 937 W 51ST PL 5308 S EMERALD AVE 939 W 51ST ST 5406 S CARPENTER ST 840 W 53RD ST 815 W 51ST ST 5149 S EMERALD AVE 5316 S HALSTED ST 5311 S CARPENTER ST 5404 S LAFLIN ST 5311 S CARPENTER ST 5422 S EMERALD AVE 4803 S THROOP ST 555 W GARFIELD BLVD 5500 S ABERDEEN ST 5719 S LAFAYETTE AVE 642 W GARFIELD BLVD 610 W 54TH PL | Owned by City | RS-3 RS-3 RS-3 RS-3 RS-3 RS-3 RS-3 RS-3 | 20 NEW CITY 20 WOODLAWN 20 WOODLAWN 20 WOODLAWN 20 WOODLAWN 20 NEW CITY 20 ENGLEWOOD 20 NEW CITY | Unverified Partially Verified Unverified Partially Verified Unverified | | - |
| 20-08-405-009-0000 20-08-123-022-0000 20-08-125-045-0000 20-08-125-045-0000 20-08-125-045-0000 20-28-129-044-0000 20-22-230-044-0000 20-22-230-044-0000 20-18-18-018-0000 20-18-18-018-0000 20-08-408-018-0000 20-08-408-018-0000 20-08-408-018-0000 20-08-408-018-0000 20-08-408-018-0000 20-08-408-018-0000 20-09-316-028-0000 20-09-310-018-0000 20-09-310-018-0000 20-09-310-018-0000 20-09-310-018-0000 20-09-310-018-0000 20-09-310-018-0000 20-09-310-018-0000 20-09-310-018-0000 20-08-13-030-0000 20-08-13-030-0000 20-08-13-030-0000 20-08-13-030-0000 20-08-13-030-0000 20-08-13-030-0000 20-08-13-030-0000 20-08-13-030-0000 20-08-13-0000 20-08-13-00000 20-08-13-00000 20-08-13-00000 20-08-13-00000 20-08-13-00000 20-08-13-00000 20-08-13-00000 20-08-13-00000 20-08-13-0000000 20-08-13-00000000 20-08-13-00000000000000000000000000000000 | 837 W 51ST ST 1236 W 50TH ST 6113 S STEWART AVE 1506 W 51ST ST 5241 S GREEN ST 6747 S RHODES AVE 6648 S EVANS AVE 6648 S EVANS AVE 6648 S EVANS AVE 5214 S MAY ST 315 W 58TH ST 315 W 58TH ST 337 W 51ST PL 5308 S EMERALD AVE 939 W 51ST ST 5406 S CARPENTER ST 840 W 53RD ST 815 W 51ST ST 5149 S EMERALD AVE 6429 S EVANS AVE 6429 S EVANS AVE 5102 S UNION AVE 5102 S UNION AVE 5103 S EMERALD AVE 6429 S EVANS AVE 5103 S UNION AVE 5104 S EMERALD AVE 6429 S EVANS AVE 5105 S HALSTED ST 857 W 49TH PL 820 W 50TH ST 5311 S CARPENTER ST 5232 S EMERALD AVE 64303 S THROOP ST 655 W GARFIELD BLVD 6500 S ABERDEEN ST 5719 S LAFAVETTE AVE 642 W GARFIELD BLVD 610 W 54TH PL 824 W 54TH PL | Owned by City | RS-3 RS-3 RS-3 RS-3 RS-3 RS-3 RS-3 RS-3 | 20 NEW CITY 20 NEW CITY 20 NEW CITY 20 ENGLEWOOD 20 NEW CITY 20 NEW CITY 20 NOODLAWN 20 WOODLAWN 20 WOODLAWN 20 WOODLAWN 20 NEW CITY 20 ENGLEWOOD 20 NEW CITY 20 ENGLEWOOD 20 NEW CITY | Unverified Partially Verified Unverified Partially Verified Unverified Partially Verified Unverified Partially Verified Unverified | | |
| 20-08-405-009-0000 20-08-123-029-0000 20-08-125-045-0000 20-08-125-045-0000 20-08-125-045-0000 20-08-125-045-0000 20-22-220-044-0000 20-22-230-044-0000 20-22-230-044-0000 20-16-216-018-0000 20-08-402-043-0000 20-08-402-043-0000 20-08-414-057-0000 20-08-414-057-0000 20-08-416-051-0000 20-09-316-025-0000 20-09-316-025-0000 20-09-310-025-0000 20-09-310-025-0000 20-09-310-025-0000 20-09-310-025-0000 20-09-310-025-0000 20-09-310-025-0000 20-09-310-025-0000 20-09-310-025-0000 20-09-310-025-0000 20-09-310-025-0000 20-08-13-031-0000 20-08-13-031-0000 20-08-13-0000 20-08-14-007-0000 20-08-14-007-0000 20-08-14-007-0000 20-08-14-007-0000 20-08-14-007-0000 20-08-14-007-0000 20-08-14-007-0000 20-08-14-007-0000 20-08-14-007-0000 20-08-14-007-0000 20-08-14-007-0000 20-08-125-006-0000 20-08-428-035-0000 20-08-325-014-0000 20-08-325-014-0000 20-08-325-014-0000 20-08-325-014-0000 20-08-325-014-0000 | 837 W 51ST ST 1236 W 50TH ST 6113 S STEWART AVE 1506 W 51ST ST 5241 S GREEN ST 6747 S RHODES AVE 6648 S EVANS AVE 6648 S EVANS AVE 6648 S EVANS AVE 5214 S MAY ST 315 W 58TH ST 5352 S HALSTED ST 937 W 51ST PL 5308 S EMERALD AVE 939 W 51ST ST 5406 S CARPENTER ST 840 W 53RD ST 815 W 53RD ST 815 W 53RD ST 5149 S EMERALD AVE 5316 S TAN 49TH PL 820 W 50TH ST 5341 S CARPENTER ST 5322 S EMERALD AVE 4803 S THROOP ST 655 W GARFIELD BLVD 5200 S ABERDEEN ST 5719 S LAFAYETTE AVE 642 W GARRIELD BLVD 610 W 54TH PL 824 W 54TH PL 824 W 54TH PL | Owned by City | RS-3 RS-3 RS-3 RS-3 RS-3 RS-3 RS-3 RS-3 | 20 NEW CITY 20 WOODLAWN 20 WOODLAWN 20 WOODLAWN 20 WOODLAWN 20 NEW CITY 20 ENGLEWOOD 20 NEW CITY | Unverified Partially Verified Unverified Partially Verified Unverified Partially Verified Unverified | | |
| 20-08-405-009-0000 20-08-123-029-0000 20-08-125-045-0000 20-08-125-045-0000 20-08-414-048-0000 20-28-412-045-0000 20-22-420-016-0000 20-22-330-044-0000 20-23-109-027-0000 20-16-216-018-0000 20-08-422-043-0000 20-08-422-043-0000 20-08-422-043-0000 20-08-425-025-0000 20-08-414-057-0000 20-08-414-057-0000 20-09-316-028-0000 20-09-316-028-0000 20-08-137-021-0000 20-08-131-031-0000 20-08-131-031-0000 20-08-131-031-0000 20-08-131-031-0000 20-08-131-031-0000 20-08-131-031-0000 20-08-131-031-0000 20-08-131-031-0000 20-08-131-031-0000 20-08-131-031-0000 20-08-131-031-0000 20-08-131-031-0000 20-08-131-031-0000 20-08-131-031-0000 20-08-131-031-0000 20-08-131-031-0000 20-08-131-031-0000 20-08-231-031-0000 20-08-231-031-0000 20-08-231-031-0000 20-08-325-014-0000 20-08-325-014-0000 20-08-325-014-0000 20-08-325-014-0000 20-08-325-014-0000 20-08-325-014-0000 20-08-325-014-0000 20-08-325-014-0000 20-08-325-014-0000 20-08-325-014-0000 20-08-325-014-0000 20-08-325-014-0000 20-08-325-014-0000 | 837 W 51ST ST 1236 W 50TH ST 1236 W 50TH ST 1236 W 50TH ST 1236 W 51ST ST 5241 S GREEN ST 5747 S RHODES AVE 6648 S EVANS AVE 6468 S UNIVERSITY AVE 5214 S MAY ST 315 W 58TH ST 5352 S HALSTED ST 937 W 51ST PL 5308 S EMERALD AVE 939 W 51ST ST 5406 S CARPENTER ST 840 W 53RD ST 815 W 51ST ST 5149 S EMERALD AVE 939 W 51ST ST 5149 S EMERALD AVE 5316 S EMERALD AVE 5318 S TAMPON TO 5516 S HALSTED ST 5514 S ALFLIN ST 5311 S CARPENTER ST 5404 S LAFLIN ST 5311 S CARPENTER ST 5522 S EMERALD AVE 4803 S THROOP ST 655 W GARFIELD BLVD 5200 S ABERDEEN ST 5719 S LAFAYETTE AVE 642 W GARFIELD BLVD 610 W 54TH PL 824 W 54TH PL 8280 S MAY ST 6010 S WABASH AVE | Owned by City | RS-3 RS-3 RS-3 RS-3 RS-3 RS-3 RS-3 RS-3 | 20 NEW CITY 20 NEW CITY 20 ENGLEWOOD 20 NEW CITY 20 NEW CITY 20 NEW CITY 20 WOODLAWN 20 WOODLAWN 20 WOODLAWN 20 NEW CITY 20 ENGLEWOOD 20 NEW CITY 20 N | Unverified Partially Verified Unverified Partially Verified Unverified Partially Verified Unverified | | |
| 20-08-405-009-0000 20-08-123-022-0000 20-08-125-045-0000 20-08-125-045-0000 20-08-125-045-0000 20-22-2402-016-0000 20-22-230-044-0000 20-22-310-9027-0000 20-16-216-018-0000 20-16-216-018-0000 20-08-406-014-0000 20-09-316-025-0000 20-08-418-057-0000 20-08-418-057-0000 20-08-418-057-0000 20-09-310-018-0000 20-09-310-018-0000 20-09-310-018-0000 20-09-310-018-0000 20-09-310-018-0000 20-09-310-018-0000 20-09-310-018-0000 20-09-310-018-0000 20-09-310-018-0000 20-09-310-018-0000 20-09-310-018-018-018-018-018-018-018-018-018-0 | 837 W 51ST ST 1236 W 50TH ST 6113 S STEWART AVE 1506 W 51ST ST 5241 S GREEN ST 6747 S RHODES AVE 6648 S EVANS AVE 6648 S EVANS AVE 6648 S EVANS AVE 5214 S MAY ST 315 W 58TH ST 315 W 58TH ST 937 W 51ST PL 5308 S EMERALD AVE 939 W 51ST ST 5406 S CARPENTER ST 840 W 53RD ST 815 W 53RD ST 815 W 53RD ST 5149 S EMERALD AVE 6429 S EVANS AVE 6429 S EVANS AVE 5102 S UNION AVE 5102 S UNION AVE 5103 S HALSTED ST 857 W 49TH PL 820 W 50TH ST 5311 S CARPENTER ST 5315 S EMERALD AVE 6429 S EVANS AVE 5102 S UNION AVE 5103 S HALSTED ST 857 W 49TH PL 820 W 50TH ST 5311 S CARPENTER ST 5325 S EMERALD AVE 6429 S EVANS AVE 6420 S EMERALD AVE 6420 M 54TH PL 8420 M 54TH PL 8420 M 54TH PL 8430 S THAROP ST 655 W GARFIELD BLVD 610 W 54TH PL 8420 M 54TH PL 8430 S MAY ST 610 S WABASH AVE 6818 S EVANS AVE | Owned by City | RS-3 RS-3 RS-3 RS-3 RS-3 RS-3 RS-3 RS-3 | 20 NEW CITY 20 WOODLAWN 20 WOODLAWN 20 WOODLAWN 20 WOODLAWN 20 WOODLAWN 20 NEW CITY 20 ENGLEWOOD 20 NEW CITY 20 NE | Unverified Partially Verified Unverified Partially Verified Unverified Partially Verified Unverified Partially Verified Unverified | | - |
| 20-08-405-009-0000 20-08-123-025-0000 20-08-125-045-0000 20-08-125-045-0000 20-08-125-045-0000 20-28-20-2016-0000 20-22-230-044-0000 20-22-3109-027-0000 20-16-216-018-0000 20-16-216-018-0000 20-08-422-043-0000 20-08-422-043-0000 20-08-425-025-0000 20-08-414-057-0000 20-08-414-057-0000 20-08-416-018-0000 20-09-316-025-0000 20-08-317-021-0000 20-08-317-021-0000 20-08-317-021-0000 20-08-317-021-0000 20-08-317-021-0000 20-08-317-021-0000 20-08-318-005-0000 20-08-317-021-0000 20-08-317-021-0000 20-08-317-021-0000 20-08-317-021-0000 20-08-317-021-0000 20-08-317-021-0000 20-08-317-021-0000 20-08-317-021-0000 20-08-317-021-0000 20-08-317-021-0000 20-08-317-021-0000 20-08-317-021-0000 20-08-317-021-0000 20-08-317-021-0000 20-08-317-021-0000 20-08-317-021-0000 20-08-317-021-0000 20-08-317-021-0000 20-08-317-021-0000 20-08-317-021-0000 20-08-317-021-0000 20-08-317-021-0000 20-08-317-021-0000 | 837 W 51ST ST 1236 W 50TH ST 6113 S STEWART AVE 1506 W 51ST ST 5241 S GREEN ST 6747 S RHODES AVE 6648 S EVANS AVE 6648 S EVANS AVE 6648 S EVANS AVE 5214 S MAY ST 315 W 58TH ST 5352 S HALSTED ST 937 W 51ST PL 5308 S EMERALD AVE 939 W 51ST ST 5406 S CARPENTER ST 840 W 53RD ST 815 W 53RD ST 815 W 53RD ST 815 W 53RD ST 5149 S EMERALD AVE 5316 S EMERALD AVE 5317 W 49TH PL 820 W 50TH ST 5340 S LAFLIN ST 5311 S CARPENTER ST 5322 S EMERALD AVE 4803 S THROOP ST 555 W GARFIELD BLVD 5200 S ABERDEEN ST 5719 S LAFAYETTE AVE 642 W GARRIELD BLVD 610 W 54TH PL 824 W 54TH PL 824 W 54TH PL 828 S EVANS AVE 6318 S EVANS AVE 6318 S EVANS AVE | Owned by City | RS-3 RS-3 RS-3 RS-3 RS-3 RS-3 RS-3 RS-3 | 20 NEW CITY 20 WOODLAWN 20 WOODLAWN 20 WOODLAWN 20 NEW CITY 20 ENGLEWOOD 20 NEW CITY 20 NE | Unverified Verified | | - |
| 20-08-405-009-0000 20-08-123-022-0000 20-08-125-045-0000 20-08-125-045-0000 20-08-125-045-0000 20-22-2402-016-0000 20-22-230-044-0000 20-22-310-9027-0000 20-16-216-018-0000 20-16-216-018-0000 20-08-406-014-0000 20-09-316-025-0000 20-08-418-057-0000 20-08-418-057-0000 20-08-418-057-0000 20-09-310-018-0000 20-09-310-018-0000 20-09-310-018-0000 20-09-310-018-0000 20-09-310-018-0000 20-09-310-018-0000 20-09-310-018-0000 20-09-310-018-0000 20-09-310-018-0000 20-09-310-018-0000 20-09-310-018-018-018-018-018-018-018-018-018-0 | 837 W 51ST ST 1236 W 50TH ST 6113 S STEWART AVE 1506 W 51ST ST 5241 S GREEN ST 6747 S RHODES AVE 6648 S EVANS AVE 6648 S EVANS AVE 6648 S EVANS AVE 5214 S MAY ST 315 W 58TH ST 315 W 58TH ST 937 W 51ST PL 5308 S EMERALD AVE 939 W 51ST ST 5406 S CARPENTER ST 840 W 53RD ST 815 W 53RD ST 815 W 53RD ST 5149 S EMERALD AVE 6429 S EVANS AVE 6429 S EVANS AVE 5102 S UNION AVE 5102 S UNION AVE 5103 S HALSTED ST 857 W 49TH PL 820 W 50TH ST 5311 S CARPENTER ST 5315 S EMERALD AVE 6429 S EVANS AVE 5102 S UNION AVE 5103 S HALSTED ST 857 W 49TH PL 820 W 50TH ST 5311 S CARPENTER ST 5325 S EMERALD AVE 6429 S EVANS AVE 6420 S EMERALD AVE 6420 M 54TH PL 8420 M 54TH PL 8420 M 54TH PL 8430 S THAROP ST 655 W GARFIELD BLVD 610 W 54TH PL 8420 M 54TH PL 8430 S MAY ST 610 S WABASH AVE 6818 S EVANS AVE | Owned by City | RS-3 RS-3 RS-3 RS-3 RS-3 RS-3 RS-3 RS-3 | 20 NEW CITY 20 WOODLAWN 20 WOODLAWN 20 WOODLAWN 20 WOODLAWN 20 WOODLAWN 20 NEW CITY 20 ENGLEWOOD 20 NEW CITY 20 NE | Unverified Partially Verified Unverified Partially Verified Unverified Partially Verified Unverified Partially Verified Unverified | | - |

| 20-08-409-001-0000 | 5201 S MAY ST | Owned by City - | RS-3 | 20 NEW CITY | Unverified | |
|------------------------------------------|--------------------------------------------|------------------------------------|--------------|-----------------------------------|------------------------------------------|-------------|
| 20-08-403-011-0000 | 5113 S CARPENTER ST | Owned by City - | B3-2 | 20 NEW CITY | Unverified | - |
| 20-08-404-012-0000 20-16-412-025-0000 | 931 W 51ST ST 6069 S LA SALLE ST | Owned by City - Owned by City - | RT-4 RS-3 | 20 NEW CITY 20 ENGLEWOOD | Unverified Unverified | - |
| 20-15-105-009-0000 | 219 E 55TH PL | Owned by City - | RM-5 | 20 WASHINGTON PARK | Partially Verified | |
| 20-15-111-004-0000 | 5610 S CALUMET AVE | Owned by City - | RM-5 | 20 WASHINGTON PARK | Partially Verified | - |
| 20-08-417-007-0000 | 5315 S ABERDEEN ST | Owned by City - | RS-3 | 20 NEW CITY | Unverified | |
| 20-08-125-031-0000 | 5028 S LAFLIN ST | Owned by City - | RT-4 | 20 NEW CITY | Unverified | - |
| 20-14-318-013-0000 | 1148 E 63RD ST | Owned by City - | PD 723 | 20 WOODLAWN | Partially Verified | 7/28/2005 - |
| 20-08-407-029-0000 | 826 W 52ND ST | Owned by City - | RS-3 | 20 NEW CITY | Unverified | - |
| 20-08-314-032-0000 | 5314 S BISHOP ST | Owned by City - | RS-3 | 20 NEW CITY | Unverified | - |
| 20-07-230-036-0000 | 5044 S ASHLAND AVE | Owned by City - Owned by City - | B3-2 RS-3 | 20 NEW CITY | Unverified Partially Verified | - |
| 20-16-220-013-0000 20-08-426-025-0000 | 5765 S PERRY AVE 5424 S MORGAN ST | Owned by City - | RS-3 | 20 WASHINGTON PARK 20 NEW CITY | Unverified | |
| 20-08-405-005-0000 | 847 W 51ST ST | Owned by City - | RS-3 | 20 NEW CITY | Partially Verified | |
| 20-08-125-042-0000 | 1512 W 51ST ST | Owned by City - | B3-2 | 20 NEW CITY | Unverified | _ |
| 20-16-220-024-0000 | 5825 S PERRY AVE | Owned by City - | RS-3 | 20 WASHINGTON PARK | Partially Verified | - |
| 20-16-200-010-0000 | 5529 S STEWART AVE | Owned by City - | RS-3 | 20 ENGLEWOOD | Unverified | |
| 20-09-317-013-0000 | 5333 S EMERALD AVE | Owned by City - | RS-3 | 20 NEW CITY | Partially Verified | - |
| 20-16-219-042-0000 | 5754 S PERRY AVE | Owned by City - | M1-1 | 20 WASHINGTON PARK | Unverified | - |
| 20-16-113-006-0000 20-16-200-007-0000 | 5715 S EMERALD AVE 5527 S STEWART AVE | Owned by City - | RS-3 RS-3 | 20 ENGLEWOOD 20 ENGLEWOOD | Partially Verified Unverified | - |
| 20-08-124-042-0000 | 5042 S JUSTINE ST | Owned by City - Owned by City - | RT-4 | 20 NEW CITY | Unverified | |
| 20-08-121-043-0000 | 1412 W 50TH ST | Owned by City - | RT-4 | 20 NEW CITY | Unverified | _ |
| 20-08-218-024-0000 | 911 W 50TH ST | Owned by City - | RS-3 | 20 NEW CITY | Unverified | |
| 20-08-111-002-0000 | 4803 S BISHOP ST | Owned by City - | RT-4 | 20 NEW CITY | Unverified | |
| 20-08-405-030-0000 | 828 W 51ST PL | Owned by City - | RS-3 | 20 NEW CITY | Unverified | |
| 20-09-301-006-0000 | 5121 S EMERALD AVE | Owned by City - | RS-3 | 20 NEW CITY | Unverified | |
| 20-08-306-001-0000 | 1259 W 51ST ST | Owned by City - | B3-2 | 20 NEW CITY | Unverified | - |
| 20-16-412-011-0000 | 6031 S LA SALLE ST 5432 S LOOMIS BLVD | Owned by City - | RS-3 | 20 ENGLEWOOD | Partially Verified | - |
| 20-08-319-031-0000 20-15-312-026-0000 | 6257 S STATE ST | Owned by City - Owned by City - | RT-4 C1-2 | 20 NEW CITY 20 WASHINGTON PARK | Partially Verified Unverified | |
| 20-09-316-034-0000 | 5332 S EMERALD AVE | Owned by City - | RS-3 | 20 NEW CITY | Unverified | |
| 20-15-111-002-0000 | 5609 S CALUMET AVE | Owned by City - | RM-5 | 20 WASHINGTON PARK | Partially Verified | _ |
| 20-16-402-016-0000 | 352 W 60TH ST | Owned by City - | RS-3 | 20 ENGLEWOOD | Unverified | - |
| 20-08-214-045-0000 | 1142 W 51ST ST | Owned by City - | B3-2 | 20 NEW CITY | Unverified | |
| 20-08-113-052-0000 | 4802 S THROOP ST | Owned by City - | RS-3 | 20 NEW CITY | Unverified | - |
| 20-08-116-023-0000 | 4910 S JUSTINE ST | Owned by City - | RT-4 | 20 NEW CITY | Unverified | - |
| 20-08-302-026-0000 | 5114 S BISHOP ST | Owned by City - | RS-3 | 20 NEW CITY | Unverified | - |
| 20-09-113-028-0000 20-15-306-018-0000 | 5032 S UNION AVE 19 E 60TH ST | Owned by City - Owned by City - | RS-3 RT-4 | 20 NEW CITY 20 WASHINGTON PARK | Unverified Unverified | - |
| 20-08-214-022-0000 | 1148 W 51ST ST | Owned by City - | B3-2 | 20 NEW CITY | Unverified | |
| 20-15-305-006-0000 | 5915 S CALUMET AVE | Owned by City - | RM-5 | 20 WASHINGTON PARK | Partially Verified | _ |
| 20-16-212-006-0000 | 5719 S WENTWORTH AVE | Owned by City - | C1-1 | 20 ENGLEWOOD | Partially Verified | - |
| 20-09-328-019-0000 | 5440 S UNION AVE | Owned by City - | RS-3 | 20 NEW CITY | Unverified | |
| 20-16-100-018-0000 | 5603 S HALSTED ST | Owned by City - | C2-2 | 20 ENGLEWOOD | Unverified | |
| 20-09-324-008-0000 | 747 W 54TH ST | Owned by City - | RS-3 | 20 NEW CITY | Partially Verified | |
| 20-08-416-020-0000 | 5351 S MAY ST | Owned by City - | RS-3 | 20 NEW CITY | Unverified | - |
| 20-15-113-021-0000 20-08-403-028-0000 | 5707 S WABASH AVE 5100 S CARPENTER ST | Owned by City - Owned by City - | RT-4 B3-2 | 20 WASHINGTON PARK 20 NEW CITY | Partially Verified Partially Verified | - |
| 20-16-102-003-0000 | 655 W GARFIELD BLVD | Owned by City - | RT-4 | 20 ENGLEWOOD | Unverified | |
| 20-08-302-017-0000 | 5139 S LAFLIN ST | Owned by City - | RS-3 | 20 NEW CITY | Unverified | _ |
| 20-08-407-013-0000 | 823 W 51ST PL | Owned by City - | RS-3 | 20 NEW CITY | Unverified | - |
| 20-09-316-037-0000 | 5340 S EMERALD AVE | Owned by City - | RS-3 | 20 NEW CITY | Partially Verified | |
| 20-16-219-050-0000 | 146 W 59TH ST | Owned by City - | RS-3 | 20 ENGLEWOOD | Partially Verified | |
| 20-08-407-017-0000 | 856 W 52ND ST | Owned by City - | RS-3 | 20 NEW CITY | Unverified | - |
| 20-08-216-026-0000 | 5018 S CARPENTER ST | Owned by City - | RS-3 | 20 NEW CITY | Unverified | - |
| 20-08-407-025-0000 20-08-124-023-0000 | 838 W 52ND ST 5053 S ASHLAND AVE | Owned by City - Owned by City - | RS-3 B3-2 | 20 NEW CITY 20 NEW CITY | Partially Verified Unverified | - |
| 20-08-407-012-0000 | 825 W 51ST PL | Owned by City - | RS-3 | 20 NEW CITY | Unverified | |
| 20-08-428-044-0000 | 5416 S HALSTED ST | Owned by City - | B3-2 | 20 NEW CITY | Unverified | |
| 20-08-430-008-0000 | 821 W 54TH PL | Owned by City - | RS-3 | 20 NEW CITY | Unverified | |
| 20-15-306-009-0000 | 6029 S STATE ST | Owned by City - | B1-2 | 20 WASHINGTON PARK | Unverified | |
| 20-16-404-031-0000 | 5936 S LA SALLE ST | Owned by City - | RS-3 | 20 ENGLEWOOD | Partially Verified | - |
| 20-15-308-010-0000 20-08-216-002-0000 | 6014 S INDIANA AVE | Owned by City - | RM-5 | 20 WASHINGTON PARK 20 NEW CITY | Unverified | - |
| 20-16-115-008-0000 | 5003 S ABERDEEN ST 5717 S LOWE AVE | Owned by City - Owned by City - | RS-3 RS-3 | 20 NEW CITY 20 ENGLEWOOD | Unverified Partially Verified | - |
| 20-08-405-014-0000 | 825 W 51ST ST | Owned by City - | RS-3 | 20 NEW CITY | Unverified | |
| 20-08-117-022-0000 | 4910 S LAFLIN ST | Owned by City - | RT-4 | 20 NEW CITY | Unverified | _ |
| 20-08-123-030-0000 | 1234 W 50TH ST | Owned by City - | RS-3 | 20 NEW CITY | Unverified | |
| 20-16-415-013-0000 | 350 W 61ST PL | Owned by City - | RS-3 | 20 ENGLEWOOD | Partially Verified | |
| 20-16-101-047-0000 | 5540 S UNION AVE | Owned by City - | RS-3 | 20 ENGLEWOOD | Unverified | - |
| 20-15-307-001-0000 | 6001 S WABASH AVE | Owned by City - | RT-4 | 20 WASHINGTON PARK | Unverified | - |
| 20-15-301-003-0000 20-16-412-037-0000 | 5915 S WABASH AVE 6005 S LA SALLE ST | Owned by City - Owned by City - | RT-4 | 20 WASHINGTON PARK | Unverified Unverified | - |
| 20-16-412-037-0000 | 5803 S LA SALLE ST | Owned by City - | RS-3 RS-3 | 20 ENGLEWOOD 20 ENGLEWOOD | Partially Verified | |
| 20-22-205-024-0000 | 6314 S LANGLEY AVE | Owned by City - | RT-4 | 20 WOODLAWN | Unverified | - |
| 20-08-216-005-0000 | 5011 S ABERDEEN ST | Owned by City - | RS-3 | 20 NEW CITY | Unverified | _ |
| 20-22-227-032-0000 | 6616 S ST LAWRENCE AVE | Owned by City - | RT-4 | 20 WOODLAWN | Unverified | - |
| 20-08-417-005-0000 | 5311 S ABERDEEN ST | Owned by City - | RS-3 | 20 NEW CITY | Unverified | |
| 20-16-102-001-0000 | 659 W GARFIELD BLVD | Owned by City - | RT-4 | 20 ENGLEWOOD | Unverified | |
| 20-08-414-039-0000 | 5213 S GREEN ST | Owned by City - | RS-3 | 20 NEW CITY | Unverified | - |
| 20-22-104-009-0000 | 6633 S STATE ST | Owned by City - | C1-2 RS-3 | 20 GREATER GRAND CROSSING | Unverified Partially Verified | - |
| 20-16-405-041-0000 20-08-409-046-0000 | 5920 S LAFAYETTE AVE 5256 S ABERDEEN ST | Owned by City - Owned by City - | RS-3 RS-3 | 20 WASHINGTON PARK 20 NEW CITY | Unverified | - |
| 20-15-303-007-0000 | 5913 S INDIANA AVE | Owned by City - | RM-5 | 20 WASHINGTON PARK | Unverified | - |
| 20-08-303-018-0000 | 5133 S BISHOP ST | Owned by City - | RS-3 | 20 NEW CITY | Unverified | - |
| 20-08-407-034-0000 | 814 W 52ND ST | Owned by City - | RS-3 | 20 NEW CITY | Unverified | - |
| 20-16-406-035-0000 | 5926 S STATE ST | Owned by City - | C1-2 | 20 WASHINGTON PARK | Unverified | - |
| 20-08-428-049-0000 | 811 W 54TH ST | Owned by City - | B3-2 | 20 NEW CITY | Unverified | - |
| 20-16-218-040-0000 | 5768 S LA SALLE ST | Owned by City - | RS-3 | 20 ENGLEWOOD | Unverified | - |
| 20-09-111-015-0000 | 735 W 49TH PL 5312 S EMERALD AVE | Owned by City - | RS-3 RS-3 | 20 NEW CITY 20 NEW CITY | Partially Verified | - |
| 20-09-316-026-0000 20-08-217-014-0000 | 5312 S EMERALD AVE 5035 S CARPENTER ST | Owned by City - Owned by City - | RS-3 | 20 NEW CITY 20 NEW CITY | Unverified Unverified | |
| 20-09-308-033-0000 | 5234 S EMERALD AVE | Owned by City - | RS-3 | 20 NEW CITY | Unverified | |
| 20-08-124-047-0000 | 1534 W 51ST ST | Owned by City - | B3-2 | 20 NEW CITY | Unverified | _ |
| 20-16-218-050-0000 | 5830 S LA SALLE ST | Owned by City - | RS-3 | 20 ENGLEWOOD | Partially Verified | |
| 20-16-415-008-0000 | 6121 S STEWART AVE | Owned by City - | RS-3 | 20 ENGLEWOOD | Partially Verified | - |
| 20-22-206-002-0000 | 707 E 63RD ST | Owned by City - | B3-3 | 20 WOODLAWN | Partially Verified | - |
| 20-08-409-045-0000 | 5254 S ABERDEEN ST | Owned by City - | RS-3 | 20 NEW CITY | Unverified | - |
| 20-22-402-004-0000 | 6715 S RHODES AVE | Owned by City - | RS-3 | 20 WOODLAWN | Partially Verified | - |

| 20-16-219-024-0000 | | | | | | | | |
|-------------------------------------------------------------------------------------------------------------------------------------------------------------------------------------------------------------------------------------------------------------------------------------------------------------------------------------------------------------------------------------------------------------------------------------------------------------------------------------------------------------------------------------------------------------------------------------------------------------------------------------------------------------------------------------------------------------------------------------------------------------------------------------------------------------------------------------------------------------------------------------------------------------------------------------------------------------------------------------------------------------------------------------------------------------------------------------------------------------------------------------------------------------------------------------------------------------------------------------------------------|----------------------------------------------------------------------------------------------------------------------------------------------------------------------------------------------------------------------------------------------------------------------------------------------------------------------------------------------------------------------------------------------------------------------------------------------------------------------------------------------------------------------------------------------------------------------------------------------------------------------------------------------------------------------------------------------------------------------------------------------------------------------------------------------------------------------------------------------------------------------------------------------------------------------------------------------------------------------------------------------------------------------------------------------------------------------------------------------------------------------------------------------------------------------------------------------------------------------------------------------------------------------------------------------------------------------------------------------------------------------------------------------------------------------------------------------------------------------------------------------------------------------------------|-------------------------------------------------------------------------------------------------------------------------------------------------------------------------------------------------------------------------------------------------------------------------------------------------------------------------------------------------------------------------------------------------------------------------------------------------------------------------------------------------------------------------------------------------------------------------------------------------------------------------------------------------------------------------------------------------------------------------------------------------------------------------------------------------------------------------------------------------------------------------------------------------------------------------------------------------------------------------------------------------------------------------------------------------------------------------------------------------------------------------------------------------------------------------------------------------------------------------------------------------------------------------------------------------------------------------------------------------------------------------------------------------------------------------------------------------------------------------------------------------------------------------------------------------------------------------------------------------------------------------------------------------------------------------------------------------------------------------------------------------|---------------------------------------------------------------|-----------------------------------------------------------------------------------------------------------------------------------------------------------------------------------------------------------------------------|--------------------------------------------------------------------------------------------------------------------------------------------------------------------------------------------------------------------------------------------------------------------------------------------------------------------------------------------------------------------------------------------------------------------------------------------------------------------------------------------------------------------------------------------------------------------------------------------------------------------------------------------------------------------------------------------------------------------------------------------------------------------------------------------------------------------------------------------------------------------------------------------------------------------------------------------------------------------------------------------------------------------------------------------------------------------------------------------------------------------------------------------------------------------------------------------------------------------------------------------------------------------------------------------------------------------------------------------------------------------------------------------------------------------------------------------------------------------------------------------------------------------------------------------------------------------------------------------------------------------------------------------------------------------------------------------------------------------------------------------------------------------------------------------------------------------------------------------------------------------------------------------------------------------------------------------------------------------------------------------------------------------------------------------------------------------------------------------------------------------------------|-----------------------------------------------------------------------------------------------------------------------------------------------------------------------------------------------------------------------------------------------------------------------------------------------------------------------------------------------------------------------------------------------------------------------------------------------------------------------------------------------------------------------------------------------------------------------------------------------------------------------------------------------------------------------------------------------------------------------------------------------------------------------------------------------------------------------------------------------------------------------------------|---------------------------------------|---|
| | 5825 S LA SALLE ST | Owned by City | - | RS-3 | 20 ENGLEWOOD | Unverified | - | - |
| 20-15-304-025-0000 | 5915 S CALUMET AVE | Owned by City | - | RM-5 | 20 WASHINGTON PARK | Partially Verified | - | - |
| 20-15-124-023-0000 | 5828 S DR MARTIN LUTHER KING JR DR | Owned by City | - | RM-5 | 20 WASHINGTON PARK | Partially Verified | - | - |
| 20-08-216-024-0000 | 5012 S CARPENTER ST | | - | RS-3 | 20 NEW CITY | Unverified | _ | _ |
| 20-08-309-044-0000 | 5258 S LAFLIN ST | | | RS-3 | 20 NEW CITY | Unverified | _ | _ |
| 20-16-102-002-0000 | 657 W GARFIELD BLVD | | _ | RT-4 | 20 ENGLEWOOD | Unverified | | |
| | | Owned by city | - | | | | - | - |
| 20-09-111-032-0000 | 704 W 50TH ST | Owned by City | - | RS-3 | 20 NEW CITY | Unverified | - | - |
| 20-17-207-011-0000 | 5545 S GREEN ST | Owned by City | - | RS-3 | 20 ENGLEWOOD | Partially Verified | - | - |
| 20-15-124-001-0000 | 5810 S CALUMET AVE | Owned by City | - | RM-5 | 20 WASHINGTON PARK | Partially Verified | - | - |
| 20-08-116-025-0000 | 4914 S JUSTINE ST | Owned by City | - | RT-4 | 20 NEW CITY | Unverified | - | - |
| 20-15-312-020-0000 | 6241 S STATE ST | Owned by City | - | C1-2 | 20 WASHINGTON PARK | Unverified | = | - |
| 20-16-218-031-0000 | 5744 S LA SALLE ST | Owned by City | - | RS-3 | 20 ENGLEWOOD | Partially Verified | - | - |
| 20-21-210-025-0000 | 6544 S YALE AVE | Owned by City | - | RT-4 | 20 ENGLEWOOD | Partially Verified | - | - |
| 20-08-217-038-0000 | 1022 W 51ST ST | | _ | B3-2 | 20 NEW CITY | Unverified | _ | _ |
| 20-09-316-007-0000 | 5317 S HALSTED ST | Owned by City | _ | C1-2 | 20 NEW CITY | Unverified | _ | _ |
| 20-15-116-004-0000 | | | | RM-5 | 20 WASHINGTON PARK | | | |
| | 5717 S INDIANA AVE | Owned by City | - | | | Partially Verified | - | - |
| 20-17-217-031-0000 | 5434 S ABERDEEN ST | Owned by City | - | RS-3 | 20 NEW CITY | Partially Verified | - | - |
| 20-16-409-024-0000 | 324 W 61ST ST | | - | RS-3 | 20 ENGLEWOOD | Partially Verified | - | - |
| 20-16-212-005-0000 | 5717 S WENTWORTH AVE | Owned by City | - | C1-1 | 20 ENGLEWOOD | Partially Verified | - | - |
| 20-08-407-021-0000 | 846 W 52ND ST | Owned by City | - | RS-3 | 20 NEW CITY | Unverified | - | - |
| 20-08-428-042-0000 | 5408 S HALSTED ST | Owned by City | - | B3-2 | 20 NEW CITY | Unverified | - | - |
| 20-08-419-037-0000 | 5304 S PEORIA ST | Owned by City | - | RS-3 | 20 NEW CITY | Unverified | - | _ |
| 20-08-426-029-0000 | 5440 S MORGAN ST | Owned by City | _ | RS-3 | 20 NEW CITY | Unverified | _ | _ |
| 20-08-315-008-0000 | 5315 S BISHOP ST | Owned by City | _ | RS-3 | 20 NEW CITY | Partially Verified | _ | _ |
| | | | | | | | | |
| 20-08-125-043-0000 | 1510 W 51ST ST | Owned by City | - | B3-2 | 20 NEW CITY | Unverified | - | - |
| 20-08-407-041-0000 | 5148 S HALSTED ST | Owned by City | - | B3-2 | 20 NEW CITY | Unverified | - | - |
| 20-08-315-004-0000 | 5307 S BISHOP ST | Owned by City | - | RS-3 | 20 NEW CITY | Unverified | - | - |
| 20-08-407-019-0000 | 852 W 52ND ST | Owned by City | - | RS-3 | 20 NEW CITY | Unverified | - | - |
| 20-08-313-026-0000 | 5304 S LAFLIN ST | Owned by City | - | RS-3 | 20 NEW CITY | Unverified | - | _ |
| 20-08-311-003-0000 | 5205 S BISHOP ST | | _ | RS-3 | 20 NEW CITY | Unverified | = | _ |
| | 5303 S ABERDEEN ST | | - | | | Unverified | | - |
| 20-08-417-002-0000 | | Owned by city | | RS-3 | 20 NEW CITY | | - | - |
| 20-16-405-031-0000 | 37 W 59TH ST | Owned by City | - | C1-2 | 20 WASHINGTON PARK | Unverified | - | - |
| 20-08-216-010-0000 | 5025 S ABERDEEN ST | Owned by City | - | RS-3 | 20 NEW CITY | Unverified | - | - |
| 20-15-111-016-0000 | 5626 S CALUMET AVE | Owned by City | - | RM-5 | 20 WASHINGTON PARK | Unverified | - | - |
| 20-09-328-003-0000 | 747 W 54TH PL | | - | B3-2 | 20 NEW CITY | Partially Verified | = | - |
| 20-09-113-026-0000 | 5034 S UNION AVE | Owned by City | | RS-3 | 20 NEW CITY | Unverified | - | _ |
| 20-09-324-011-0000 | 739 W 54TH ST | Owned by City | _ | RS-3 | 20 NEW CITY | Unverified | = | _ |
| | | | | | | | | |
| 20-08-213-014-0000 | 825 W 49TH PL | Owned by City | - | RS-3 | 20 NEW CITY | Unverified | - | - |
| 20-09-309-014-0000 | 5233 S EMERALD AVE | | - | RS-3 | 20 NEW CITY | Partially Verified | - | - |
| 20-09-329-038-0000 | 618 W GARFIELD BLVD | Owned by City | - | RS-3 | 20 NEW CITY | Unverified | - | - |
| 20-22-204-019-0000 | 6349 S ST LAWRENCE AVE | Owned by City | - | RT-4 | 20 WOODLAWN | Partially Verified | - | - |
| 20-08-405-013-0000 | 829 W 51ST ST | Owned by City | - | RS-3 | 20 NEW CITY | Partially Verified | - | - |
| 20-08-122-032-0000 | 1342 W 50TH ST | | _ | RT-4 | 20 NEW CITY | Unverified | = | _ |
| 20-09-325-010-0000 | 620 W 54TH PL | Owned by City | | RS-3 | 20 NEW CITY | Unverified | | |
| | | | - | | | | - | - |
| 20-16-102-065-0000 | 5602 S LOWE AVE | Owned by City | - | RS-3 | 20 ENGLEWOOD | Unverified | - | - |
| 20-08-310-005-0000 | 5215 S LAFLIN ST | Owned by City | - | RS-3 | 20 NEW CITY | Partially Verified | - | - |
| 20-15-310-025-0000 | 6032 S CALUMET AVE | Owned by City | - | RM-5 | 20 WASHINGTON PARK | Unverified | - | - |
| 20-15-123-015-0000 | 5818 S CALUMET AVE | Owned by City | - | RM-5 | 20 WASHINGTON PARK | Partially Verified | - | - |
| 20-08-319-019-0000 | 5404 S LOOMIS BLVD | Owned by City | - | RT-4 | 20 NEW CITY | Partially Verified | - | - |
| 20-16-407-002-0000 | 355 W 60TH ST | Owned by City | - | RS-3 | 20 ENGLEWOOD | Partially Verified | - | - |
| 20-15-316-018-0000 | 6233 S PRAIRIE AVE | Owned by City | _ | RM-5 | 20 WASHINGTON PARK | Unverified | - | _ |
| | | | | | | | | |
| 20-15-105-016-0000 | 220 E 56TH ST | Owned by City | - | RM-5 | 20 WASHINGTON PARK | Partially Verified | - | - |
| 20-21-116-040-0000 | 6558 S UNION AVE | Owned by City | - | RT-4 | 20 ENGLEWOOD | Partially Verified | - | - |
| 20-08-219-019-0000 | 856 W 50TH PL | Owned by City | - | RS-3 | 20 NEW CITY | Unverified | - | - |
| | | | | | | | | |
| 20-08-314-016-0000 | 5339 S LAFLIN ST | Owned by City | - | RS-3 | 20 NEW CITY | Unverified | - | - |
| 20-08-314-016-0000 20-08-404-011-0000 | 5339 S LAFLIN ST 933 W 51ST ST | | - | RS-3 RT-4 | 20 NEW CITY 20 NEW CITY | Unverified Unverified | - | - |
| | | | - - | | | | • | - |
| 20-08-404-011-0000 | 933 W 51ST ST | Owned by City Owned by City | - | RT-4 | 20 NEW CITY | Unverified | - | - |
| 20-08-404-011-0000 20-08-315-022-0000 20-15-109-051-0000 | 933 W 51ST ST 5343 S BISHOP ST 5644 S INDIANA AVE | Owned by City Owned by City Owned by City | - - - | RT-4 RS-3 RM-5 | 20 NEW CITY 20 NEW CITY 20 WASHINGTON PARK | Unverified Unverified Unverified | | - |
| 20-08-404-011-0000 20-08-315-022-0000 20-15-109-051-0000 20-22-105-046-0000 | 933 W 51ST ST 5343 S BISHOP ST 5644 S INDIANA AVE 6638 S MICHIGAN AVE | Owned by City Owned by City Owned by City Owned by City | - - - | RT-4 RS-3 RM-5 RS-3 | 20 NEW CITY 20 NEW CITY 20 WASHINGTON PARK 20 GREATER GRAND CROSSING | Unverified Unverified Unverified Partially Verified | - | - |
| 20-08-404-011-0000 20-08-315-022-0000 20-15-109-051-0000 20-22-105-046-0000 20-09-316-013-0000 | 933 W 51ST ST 5343 S BISHOP ST 5644 S INDIANA AVE 6638 S MICHIGAN AVE 5333 S HALSTED ST | Owned by City Owned by City Owned by City Owned by City Owned by City | - - - - | RT-4 RS-3 RM-5 RS-3 C1-2 | 20 NEW CITY 20 NEW CITY 20 WASHINGTON PARK 20 GREATER GRAND CROSSING 20 NEW CITY | Unverified Unverified Unverified Partially Verified Unverified | - - - - - | - |
| 20-08-404-011-0000 20-08-315-022-0000 20-15-109-051-0000 20-22-105-046-0000 20-09-316-013-0000 20-16-209-014-0000 | 933 W 51ST ST 5343 S BISHOP ST 5644 S INDIANA AVE 6638 S MICHIGAN AVE 5333 S HALSTED ST 330 W 58TH ST | Owned by City Owned by City Owned by City Owned by City Owned by City Owned by City | - - - | RT-4 RS-3 RM-5 RS-3 C1-2 RS-3 | 20 NEW CITY 20 NEW CITY 20 WASHINGTON PARK 20 GREATER GRAND CROSSING 20 NEW CITY 20 ENGLEWOOD | Unverified Unverified Unverified Partially Verified Unverified Unverified | - - - - - - - | - |
| 20-08-404-011-0000 20-08-315-022-0000 20-15-109-051-0000 20-22-105-046-0000 20-09-316-013-0000 20-09-113-037-0000 | 933 W 51ST ST 5343 S BISHOP ST 5644 S INDIANA AVE 6638 S MICHIGAN AVE 5333 S HALSTED ST 330 W 58TH ST 722 W 51ST ST | Owned by City Owned by City Owned by City Owned by City Owned by City Owned by City Owned by City | - - - | RT-4 RS-3 RM-5 RS-3 C1-2 RS-3 RS-3 | 20 NEW CITY 20 NEW CITY 20 WASHINGTON PARK 20 GREATER GRAND CROSSING 20 NEW CITY 20 ENGLEWOOD 20 NEW CITY | Unverified Unverified Unverified Partially Verified Unverified Unverified Partially Verified | · · · · · · · · · · · · · · · · · · · | - |
| 20-08-404-011-0000 20-08-315-022-0000 20-15-109-051-0000 20-22-105-046-0000 20-09-316-013-0000 20-16-209-014-0000 | 933 W 51ST ST 5343 S BISHOP ST 5644 S INDIANA AVE 6638 S MICHIGAN AVE 5333 S HALSTED ST 330 W 58TH ST | Owned by City Owned by City Owned by City Owned by City Owned by City Owned by City | - - - | RT-4 RS-3 RM-5 RS-3 C1-2 RS-3 RS-3 RT-4 | 20 NEW CITY 20 NEW CITY 20 WASHINGTON PARK 20 GREATER GRAND CROSSING 20 NEW CITY 20 ENGLEWOOD 20 NEW CITY 20 ENGLEWOOD | Unverified Unverified Unverified Partially Verified Unverified Unverified | | - |
| 20-08-404-011-0000 20-08-315-022-0000 20-15-109-051-0000 20-22-105-046-0000 20-09-316-013-0000 20-09-113-037-0000 | 933 W 51ST ST 5343 S BISHOP ST 5644 S INDIANA AVE 6638 S MICHIGAN AVE 5333 S HALSTED ST 330 W 58TH ST 722 W 51ST ST | Owned by City Owned by City Owned by City Owned by City Owned by City Owned by City Owned by City | - - - | RT-4 RS-3 RM-5 RS-3 C1-2 RS-3 RS-3 | 20 NEW CITY 20 NEW CITY 20 WASHINGTON PARK 20 GREATER GRAND CROSSING 20 NEW CITY 20 ENGLEWOOD 20 NEW CITY | Unverified Unverified Unverified Partially Verified Unverified Unverified Partially Verified | | - |
| 20-08-404-011-0000 20-08-315-022-0000 20-15-109-051-0000 20-22-105-046-0000 20-09-316-013-0000 20-16-209-014-0000 20-09-113-037-0000 20-21-116-039-0000 | 933 W 51ST ST 5343 S BISHOP ST 5644 S INDIANA AVE 6638 S MICHIGAN AVE 5333 S HALSTED ST 330 W 58TH ST 722 W 51ST ST 6556 S UNION AVE | Owned by City Owned by City | - - - | RT-4 RS-3 RM-5 RS-3 C1-2 RS-3 RS-3 RT-4 | 20 NEW CITY 20 NEW CITY 20 WASHINGTON PARK 20 GREATER GRAND CROSSING 20 NEW CITY 20 ENGLEWOOD 20 NEW CITY 20 ENGLEWOOD | Unverified Unverified Unverified Partially Verified Unverified Unverified Partially Verified Partially Verified | | - |
| 20-08-404-011-0000 20-08-315-022-0000 20-15-109-051-0000 20-22-105-046-0000 20-09-316-013-0000 20-09-113-037-0000 20-09-113-037-0000 20-21-116-039-0000 20-15-114-005-0000 | 933 W 51ST ST 5343 S BISHOP ST 5644 S INDIANA AVE 6638 S MICHIGAN AVE 5333 S HALSTED ST 330 W 58TH ST 722 W 51ST ST 6556 S UNION AVE 5724 S MICHIGAN AVE | Owned by City Owned by City | - - - | RT-4 RS-3 RM-5 RS-3 C1-2 RS-3 RS-3 RT-4 RM-5 | 20 NEW CITY 20 NEW CITY 20 WASHINGTON PARK 20 GREATER GRAND CROSSING 20 NEW CITY 20 ENGLEWOOD 20 NEW CITY 20 ENGLEWOOD 20 WASHINGTON PARK | Unverified Unverified Unverified Partially Verified Unverified Partially Verified Partially Verified Partially Verified Partially Verified | | - |
| 20-08-404-011-0000 20-08-315-022-0000 20-15-109-051-0000 20-22-105-046-0000 20-09-316-013-0000 20-19-13-037-0000 20-15-114-005-0000 20-15-114-005-0000 20-09-112-002-0000 20-09-112-002-0000 | 933 W 51ST ST 5343 S BISHOP ST 5644 S INDIANA AVE 6638 S MICHIGAN AVE 5333 S HALSTED ST 330 W 58TH ST 722 W 51ST ST 6556 S UNION AVE 5724 S MICHIGAN AVE 728 W 54TH PL 5003 S HALSTED ST | Owned by City Owned by City | - - - | RT-4 RS-3 RM-5 RS-3 C1-2 RS-3 RS-3 RT-4 RM-5 RS-3 B3-2 | 20 NEW CITY 20 NEW CITY 20 WASHINGTON PARK 20 GREATER GRAND CROSSING 20 NEW CITY 20 ENGLEWOOD 20 NEW CITY 20 ENGLEWOOD 20 WASHINGTON PARK 20 NEW CITY 20 ENGLEWOOD | Unverified Unverified Unverified Partially Verified Unverified Partially Verified Partially Verified Partially Verified Unverified Unverified | | - |
| 20-08-404-011-0000 20-08-315-022-0000 20-15-109-051-0000 20-22-105-046-0000 20-09-316-013-0000 20-09-113-037-0000 20-09-113-037-0000 20-113-116-039-0000 20-09-324-029-0000 20-09-112-002-0000 20-08-123-031-0000 | 933 W 51ST ST 5343 S BISHOP ST 5644 S INDIANA AVE 6638 S MICHIGAN AVE 5333 S HALSTED ST 330 W 58TH ST 722 W 51ST ST 6556 S UNION AVE 5724 S MICHIGAN AVE 728 W 54TH PL 5003 S HALSTED ST 1232 W 50TH ST | Owned by City Owned by City | - - - - - - - - - - - - - | RT-4 RS-3 RM-5 RS-3 C1-2 RS-3 RS-3 RT-4 RM-5 RS-3 B3-2 RS-3 | 20 NEW CITY 20 NEW CITY 20 WASHINGTON PARK 20 GREATER GRAND CROSSING 20 NEW CITY 20 ENGLEWOOD 20 NEW CITY 20 ENGLEWOOD 20 WASHINGTON PARK 20 NEW CITY 20 NEW CITY 20 NEW CITY 20 NEW CITY | Unverified Unverified Partially Verified Unverified Unverified Unverified Partially Verified Partially Verified Unverified Unverified Unverified | | |
| 20-08-404-011-0000 20-08-315-022-0000 20-15-109-051-0000 20-22-105-046-0000 20-09-316-013-0000 20-09-113-037-0000 20-113-037-0000 20-113-039-0000 20-09-112-005-0000 20-09-112-005-0000 20-09-112-002-0000 20-09-113-031-0000 | 933 W 51ST ST 5343 S BISHOP ST 5644 S INDIANA AVE 6638 S MICHIGAN AVE 5333 S HALSTED ST 330 W 58TH ST 722 W 51ST ST 6556 S UNION AVE 5724 S MICHIGAN AVE 728 W 54TH PL 5003 S HALSTED ST 1232 W 50TH ST 742 W 51ST ST | Owned by City | - - - | RT-4 RS-3 RM-5 RS-3 C1-2 RS-3 RS-3 RT-4 RM-5 RS-3 B3-2 RS-3 C1-2 | 20 NEW CITY 20 NEW CITY 20 WASHINGTON PARK 20 GREATER GRAND CROSSING 20 NEW CITY 20 ENGLEWOOD 20 NEW CITY 20 ENGLEWOOD 20 WASHINGTON PARK 20 NEW CITY | Unverified Unverified Unverified Partially Verified Unverified Unverified Partially Verified Partially Verified Partially Verified Unverified Unverified Unverified Unverified Partially Verified Partially Verified | | |
| 20-08-404-011-0000 20-08-315-022-0000 20-15-109-051-0000 20-22-105-046-0000 20-09-316-013-0000 20-09-113-037-0000 20-15-114-005-0000 20-15-114-005-0000 20-09-112-002-0000 20-09-112-002-0000 20-08-123-031-0000 20-09-112-002-0000 20-08-123-031-0000 20-08-123-031-0000 20-08-420-025-0000 | 933 W 51ST ST 5343 S BISHOP ST 5644 S INDIANA AVE 6638 S MICHIGAN AVE 5333 S HALSTED ST 330 W 58TH ST 722 W 51ST ST 6556 S UNION AVE 5724 S MICHIGAN AVE 728 W 54TH PL 5003 S HALSTED ST 1232 W 50TH ST 724 W 50TH ST 724 W 53TR DPL | Owned by City | - - - - - - - - - - - - - | RT-4 RS-3 RM-5 RS-3 C1-2 RS-3 RS-3 RT-4 RM-5 RS-3 B3-2 RS-3 C1-2 RS-3 | 20 NEW CITY 20 NEW CITY 20 WASHINGTON PARK 20 GREATER GRAND CROSSING 20 NEW CITY 20 ENGLEWOOD 20 NEW CITY 20 ENGLEWOOD 20 WASHINGTON PARK 20 NEW CITY | Unverified Unverified Unverified Partially Verified Unverified Unverified Partially Verified Partially Verified Partially Verified Unverified Unverified Unverified Unverified Unverified Unverified Partially Verified Partially Verified | | |
| 20-08-404-011-0000 20-08-315-022-0000 20-15-109-051-0000 20-22-105-046-0000 20-09-316-013-0000 20-09-316-013-0000 20-09-113-037-0000 20-113-037-0000 20-09-324-029-0000 20-09-112-002-0000 20-09-113-032-0000 20-09-113-029-0000 20-09-113-029-0000 20-08-123-031-0000 20-09-105-0010-0000 | 933 W 51ST ST 5343 S BISHOP ST 5644 S INDIANA AVE 6638 S MICHIGAN AVE 5333 S HALSTED ST 330 W 58TH ST 722 W 51ST ST 6556 S UNION AVE 5724 S MICHIGAN AVE 728 W 54TH PL 5003 S HALSTED ST 1232 W 50TH ST 742 W 51ST ST 836 W 53RD PL 633 E 63RD ST | Owned by City | - - - - - - - - - - - - - | RT-4 RS-3 RM-5 RS-3 C1-2 RS-3 RT-4 RM-5 RS-3 RS-3 RS-3 RS-3 RS-3 RS-3 RS-3 RS-3 | 20 NEW CITY 20 NEW CITY 20 WASHINGTON PARK 20 GREATER GRAND CROSSING 20 NEW CITY 20 ENGLEWOOD 20 NEW CITY 20 ENGLEWOOD 20 WASHINGTON PARK 20 NEW CITY | Unverified Unverified Unverified Unverified Unverified Unverified Unverified Partially Verified Partially Verified Partially Verified Unverified Unverified Unverified Unverified Unverified Partially Verified Partially Verified Partially Verified | | |
| 20-08-404-011-0000 20-08-315-022-0000 20-15-109-051-0000 20-22-105-046-0000 20-09-316-013-0000 20-09-113-037-0000 20-21-116-039-0000 20-09-112-005-0000 20-09-112-002-0000 20-09-112-002-0000 20-09-113-037-0000 20-08-123-031-0000 20-08-123-0000 20-08-123-10000 20-08-123-10000 20-08-123-10000 20-08-123-10000 | 933 W 51ST ST 5343 S BISHOP ST 5644 S INDIANA AVE 6638 S MICHIGAN AVE 5333 S HALSTED ST 330 W 58TH ST 722 W 51ST ST 6556 S UNION AVE 5724 S MICHIGAN AVE 728 W 54TH PL 5003 S HALSTED ST 1232 W 50TH ST 742 W 51ST ST 636 G SABO PL 633 E 63RD ST 5726 S WABASH AVE | Owned by City | - - - - - - - - - - - - - | RT-4 RS-3 RM-5 RS-3 C1-2 RS-3 RS-3 RT-4 RM-5 RS-3 RS-3 RS-3 RS-3 RS-3 RS-3 RS-3 RT-4 | 20 NEW CITY 20 NEW CITY 20 WASHINGTON PARK 20 GREATER GRAND CROSSING 20 NEW CITY 20 ENGLEWOOD 20 NEW CITY 20 ENGLEWOOD 20 WASHINGTON PARK 20 NEW CITY 20 WOODLAWN 20 WASHINGTON PARK | Unverified Unverified Unverified Partially Verified Unverified Partially Verified Partially Verified Partially Verified Unverified Unverified Unverified Partially Verified Partially Verified Partially Verified Unverified Unverified Unverified Unverified Unverified Unverified Unverified | | |
| 20-08-404-011-0000 20-08-315-022-0000 20-15-109-051-0000 20-22-105-046-0000 20-09-316-013-0000 20-09-316-013-0000 20-09-113-037-0000 20-113-037-0000 20-09-324-029-0000 20-09-112-002-0000 20-09-113-032-0000 20-09-113-029-0000 20-09-113-029-0000 20-08-123-031-0000 20-09-105-0010-0000 | 933 W 51ST ST 5343 S BISHOP ST 5644 S INDIANA AVE 6638 S MICHIGAN AVE 5333 S HALSTED ST 330 W 58TH ST 722 W 51ST ST 6556 S UNION AVE 5724 S MICHIGAN AVE 728 W 54TH PL 5003 S HALSTED ST 1232 W 50TH ST 742 W 51ST ST 836 W 53RD PL 633 E 63RD ST | Owned by City | - - - - - - - - - - - - - | RT-4 RS-3 RM-5 RS-3 C1-2 RS-3 RT-4 RM-5 RS-3 RS-3 RS-3 RS-3 RS-3 RS-3 RS-3 RS-3 | 20 NEW CITY 20 NEW CITY 20 WASHINGTON PARK 20 GREATER GRAND CROSSING 20 NEW CITY 20 ENGLEWOOD 20 NEW CITY 20 ENGLEWOOD 20 WASHINGTON PARK 20 NEW CITY | Unverified Unverified Unverified Unverified Unverified Unverified Unverified Partially Verified Partially Verified Partially Verified Unverified Unverified Unverified Unverified Unverified Partially Verified Partially Verified Partially Verified | | |
| 20-08-404-011-0000 20-08-315-022-0000 20-15-109-051-0000 20-22-105-046-0000 20-09-316-013-0000 20-09-113-037-0000 20-21-116-039-0000 20-09-112-005-0000 20-09-112-002-0000 20-09-112-002-0000 20-09-113-037-0000 20-08-123-031-0000 20-08-123-0000 20-08-123-10000 20-08-123-10000 20-08-123-10000 20-08-123-10000 | 933 W 51ST ST 5343 S BISHOP ST 5644 S INDIANA AVE 6638 S MICHIGAN AVE 5333 S HALSTED ST 330 W 58TH ST 722 W 51ST ST 6556 S UNION AVE 5724 S MICHIGAN AVE 728 W 54TH PL 5003 S HALSTED ST 1232 W 50TH ST 742 W 51ST ST 636 G SABO PL 633 E 63RD ST 5726 S WABASH AVE | Owned by City | | RT-4 RS-3 RM-5 RS-3 C1-2 RS-3 RS-3 RT-4 RM-5 RS-3 RS-3 RS-3 RS-3 RS-3 RS-3 RS-3 RT-4 | 20 NEW CITY 20 NEW CITY 20 WASHINGTON PARK 20 GREATER GRAND CROSSING 20 NEW CITY 20 ENGLEWOOD 20 NEW CITY 20 ENGLEWOOD 20 WASHINGTON PARK 20 NEW CITY 20 WOODLAWN 20 WASHINGTON PARK | Unverified Unverified Unverified Partially Verified Unverified Partially Verified Partially Verified Partially Verified Unverified Unverified Unverified Partially Verified Partially Verified Partially Verified Unverified Unverified Unverified Unverified Unverified Unverified Unverified | | |
| 20-08-404-011-0000 20-08-315-022-0000 20-13-109-051-0000 20-02-105-046-0000 20-09-316-013-0000 20-09-113-037-0000 20-21-116-039-0000 20-15-114-005-0000 20-09-112-002-0000 20-09-112-002-0000 20-08-123-031-0000 20-08-123-031-0000 20-08-420-025-0000 20-08-420-025-0000 20-08-422-039-0000 20-08-422-039-0000 | 933 W 51ST ST 5343 S BISHOP ST 5644 S INDIANA AVE 6638 S MICHIGAN AVE 5333 S HALSTED ST 330 W S8TH ST 722 W 51ST ST 6556 S UNION AVE 5724 S MICHIGAN AVE 728 W 54TH PL 5003 S HALSTED ST 1232 W 50TH ST 742 W 51ST ST 836 W 53RD PL 633 E 63RD ST 5726 S WABASH AVE 5342 S HALSTED ST | Owned by City | | RT-4 RS-3 RM-5 RS-3 C1-2 RS-3 RS-3 RT-4 RM-5 RS-3 B3-2 C1-2 RS-3 B3-3 C1-2 RS-3 B3-3 C1-2 RS-3 B3-3 C1-2 RS-3 B3-3 C1-2 RS-3 C1-2 RS-3 C1-2 RS-3 C1-2 RS-3 C1-2 RS-3 RS-3 RT-4 C1-2 | 20 NEW CITY 20 NEW CITY 20 WASHINGTON PARK 20 GREATER GRAND CROSSING 20 NEW CITY 20 ENGLEWOOD 20 NEW CITY 20 ENGLEWOOD 20 WASHINGTON PARK 20 NEW CITY 20 WASHINGTON PARK 20 NEW CITY | Unverified Unverified Unverified Partially Verified Partially Verified Partially Verified Partially Verified Partially Verified Unverified Unverified Unverified Unverified Partially Verified Partially Verified Partially Verified Partially Verified Unverified Unverified Unverified Unverified Unverified Unverified | | |
| 20-08-404-011-0000 20-08-315-022-0000 20-15-109-051-0000 20-22-105-046-0000 20-09-316-013-0000 20-09-313-013-0000 20-113-037-0000 20-113-037-0000 20-09-314-005-0000 20-09-314-005-0000 20-09-112-002-0000 20-09-113-029-0000 20-08-123-031-0000 20-08-123-0000 20-08-123-0000 20-08-123-0000 20-08-123-0000 20-08-313-0000 20-08-313-0000 20-08-313-0000 20-08-313-0000 20-08-313-0000 20-08-313-0000 | 933 W 51ST ST 5343 S BISHOP ST 5644 S INDIANA AVE 6638 S MICHIGAN AVE 6638 S MICHIGAN AVE 5333 S HALSTED ST 330 W 58TH ST 722 W 51ST ST 6556 S UNION AVE 5724 S MICHIGAN AVE 728 W 54TH PL 5003 S HALSTED ST 1232 W 50TH ST 742 W 51ST ST 836 W 53RD PL 633 E 63RD ST 5726 S WABASH AVE 5342 S HALSTED ST 5726 S WABASH AVE 5342 S HALSTED ST 5124 S LOOMIS BLVD 5709 S MICHIGAN AVE | Owned by City | | RT-4 RS-3 RM-5 RS-3 C1-2 RS-3 RT-4 RM-5 | 20 NEW CITY 20 NEW CITY 20 WASHINGTON PARK 20 GREATER GRAND CROSSING 20 NEW CITY 20 ENGLEWOOD 20 NEW CITY 20 ENGLEWOOD 20 WASHINGTON PARK 20 NEW CITY 20 WOODLAWN 20 WASHINGTON PARK 20 NEW CITY 20 WOODLAWN 20 WASHINGTON PARK 20 NEW CITY 20 NEW CITY | Unverified Unverified Unverified Partially Verified Partially Verified Partially Verified Partially Verified Partially Verified Unverified Unverified Unverified Partially Verified Partially Verified Partially Verified Unverified | | |
| 20-08-404-011-0000 20-08-315-022-0000 20-12-109-051-0000 20-22-105-046-0000 20-09-316-013-0000 20-09-316-013-0000 20-09-113-037-0000 20-15-114-005-0000 20-09-324-029-0000 20-09-112-002-0000 20-09-112-002-0000 20-09-113-029-0000 20-08-420-90000 20-08-420-90000 20-08-420-90000 20-08-420-90000 20-08-420-90000 20-08-420-90000 20-15-113-027-0000 20-08-420-90000 20-08-303-031-0000 20-15-115-002-00000 20-15-115-002-00000 20-17-207-021-00000 | 933 W 51ST ST 5343 S BISHOP ST 5644 S INDIANA AVE 6638 S MICHIGAN AVE 6638 S MICHIGAN AVE 5333 S HALSTED ST 330 W 58TH ST 722 W 51ST ST 6556 S UNION AVE 5724 S MICHIGAN AVE 728 W 54TH PL 5003 S HALSTED ST 1232 W 50TH ST 742 W 51ST ST 836 W 53RD PL 633 E 63RD ST 5726 S WABASH AVE 5342 S HALSTED ST 5124 S LOOMIS BLVD 5709 S MICHIGAN AVE 5544 S HALSTED ST | Owned by City | | RT-4 RS-3 RM-5 RS-3 C1-2 RS-3 RS-3 RT-4 RM-5 RS-3 B3-2 RS-3 B3-2 RS-3 B3-2 RS-3 B3-3 C1-2 RS-3 B3-3 B3-3 B3-3 B3-3 B3-3 B3-3 B3-3 | 20 NEW CITY 20 NEW CITY 20 WASHINGTON PARK 20 GREATER GRAND CROSSING 20 NEW CITY 20 ENGLEWOOD 20 NEW CITY 20 ENGLEWOOD 20 WASHINGTON PARK 20 NEW CITY 20 WOODLAWN 20 WASHINGTON PARK 20 NEW CITY 20 NEW CITY 20 NEW CITY 20 NEW CITY 20 WOODLAWN 20 WASHINGTON PARK 20 NEW CITY 20 WASHINGTON PARK 20 ENGLEWOOD | Unverified Unverified Unverified Unverified Unverified Unverified Unverified Partially Verified Partially Verified Partially Verified Unverified Partially Verified Partially Verified | | |
| 20-08-404-011-0000 20-08-315-022-0000 20-15-109-051-0000 20-22-105-046-0000 20-09-316-013-0000 20-09-316-013-0000 20-09-113-037-0000 20-113-037-0000 20-09-114-005-0000 20-09-324-029-0000 20-09-112-002-0000 20-09-113-029-0000 20-08-123-031-0000 20-15-113-029-0000 20-15-113-027-0000 20-15-113-027-0000 20-15-115-002-0000 20-15-115-002-0000 20-15-115-002-0000 20-15-115-002-0000 20-15-115-002-0000 20-15-115-002-0000 20-15-115-002-0000 20-15-115-002-0000 20-15-115-002-0000 20-15-22-00000 20-15-22-00000 20-15-22-000000 20-15-22-000000 20-15-210-00000000 20-15-210-000000000000000000000000000000 | 933 W 51ST ST 5343 S BISHOP ST 5644 S INDIANA AVE 6638 S MICHIGAN AVE 6638 S MICHIGAN AVE 5333 S HALSTED ST 320 W 58TH ST 722 W 51ST ST 6556 S UNION AVE 5724 S MICHIGAN AVE 728 W 54TH PL 5003 S HALSTED ST 1232 W 50TH ST 742 W 51ST ST 836 W 53RD PL 633 E 63RD ST 5726 S WABASH AVE 5342 S HALSTED ST 5124 S LOOMIS BLVD 5709 S MICHIGAN AVE 5709 S MICHIGAN AVE 5445 S HALSTED ST 5716 S WABASH AVE 5709 S MICHIGAN AVE 5709 S MICHIGAN AVE 5741 S EVANS AVE | Owned by City | | RT-4 RS-3 RM-5 RS-3 C1-2 RS-3 RT-4 RM-5 RS-3 RT-4 RM-5 RS-3 B3-2 RS-3 RT-4 C1-2 RS-3 B3-3 RT-4 RM-5 RS-3 RT-4 RM-5 RS-3 RT-4 RS-3 RT-4 RM-5 RS-3 RT-4 RM-5 RS-3 RT-4 RM-5 RS-3 RS-3 RT-4 RM-5 RS-3 RS-3 RS-3 RS-3 RS-3 RS-3 | 20 NEW CITY 20 NEW CITY 20 WASHINGTON PARK 20 GREATER GRAND CROSSING 20 NEW CITY 20 ENGLEWOOD 20 NEW CITY 20 ENGLEWOOD 20 NEW CITY 20 ENGLEWOOD 20 WASHINGTON PARK 20 NEW CITY 20 WOODLAWN 20 WASHINGTON PARK 20 NEW CITY | Unverified Unverified Unverified Unverified Unverified Unverified Unverified Partially Verified Partially Verified Partially Verified Unverified Unverified Unverified Unverified Partially Verified Partially Verified Unverified Partially Verified Partially Verified | | |
| 20-08-404-011-0000 20-08-315-022-0000 20-15-109-051-0000 20-22-105-046-0000 20-09-316-013-0000 20-09-316-013-0000 20-113-037-0000 20-113-037-0000 20-09-314-005-0000 20-09-314-005-0000 20-09-112-002-0000 20-09-113-029-0000 20-08-123-031-0000 20-08-123-0000 20-08-123-0000 20-08-133-0000 20-15-113-027-0000 20-08-422-039-0000 20-08-422-039-0000 20-08-4303-031-0000 20-15-115-002-0000 20-17-207-021-0000 20-17-207-021-0000 20-18-402-0200000 20-08-402-020000000000000000000000000000 | 933 W 51ST ST 5343 S BISHOP ST 5644 S INDIANA AVE 6638 S MICHIGAN AVE 6638 S MICHIGAN AVE 5333 S HALSTED ST 330 W 58TH ST 722 W 51ST ST 6556 S UNION AVE 5724 S MICHIGAN AVE 728 W 54TH PL 5003 S HALSTED ST 1232 W 50TH ST 742 W 51ST ST 836 W 53RD PL 633 E 63RD ST 5726 S WABASH AVE 5342 S HALSTED ST 5726 S WABASH AVE 5342 S HALSTED ST 5726 S WABASH AVE 5343 K SHALSTED ST 57124 S LOOMIS BLVD 5709 S MICHIGAN AVE 5544 S HALSTED ST 6711 S EVANS AVE 5133 S ABERDEEN ST | Owned by City | | RT-4 RS-3 RS-3 RS-3 RS-3 RS-3 RS-3 RS-3 RS-3 | 20 NEW CITY 20 NEW CITY 20 WASHINGTON PARK 20 GREATER GRAND CROSSING 20 NEW CITY 20 ENGLEWOOD 20 NEW CITY 20 ENGLEWOOD 20 WASHINGTON PARK 20 NEW CITY 20 WOODLAWN 20 WASHINGTON PARK 20 NEW CITY 20 NEW CITY 20 WOODLAWN 20 TO NEW CITY 20 NEW CITY | Unverified Unverified Unverified Partially Verified Partially Verified Partially Verified Partially Verified Partially Verified Partially Verified Unverified Unverified Unverified Partially Verified Partially Verified Unverified Unverified Unverified Unverified Unverified Unverified Unverified Partially Verified Partially Verified Partially Verified Partially Verified | | |
| 20-08-404-011-0000 20-08-315-022-0000 20-12-109-051-0000 20-22-105-046-0000 20-09-316-013-0000 20-09-316-013-0000 20-09-113-037-0000 20-09-113-037-0000 20-09-112-002-0000 20-09-112-002-0000 20-08-123-031-0000 20-09-112-002-0000 20-08-20-0000 20-15-113-027-0000 20-15-113-027-0000 20-15-113-027-0000 20-15-113-027-0000 20-15-113-027-0000 20-15-115-0000 20-15-115-0000 20-15-115-0000 20-15-115-0000 20-17-270-021-0000 20-18-40-005-0000 20-08-402-020-0000 20-08-402-020-0000 | 933 W 51ST ST 5343 S BISHOP ST 5644 S INDIANA AVE 6638 S MICHIGAN AVE 6638 S MICHIGAN AVE 5330 W 58TH ST 722 W 51ST ST 722 W 51ST ST 6556 S UNION AVE 5724 S MICHIGAN AVE 728 W 54TH PL 5003 S HALSTED ST 1232 W 50TH ST 742 W 51ST ST 1232 W 50TH ST 742 W 51ST ST 836 W 53RD PL 633 E 63RD ST 5726 S WABASH AVE 5342 S HALSTED ST 5124 S LOOMIS BLVD 5709 S MICHIGAN AVE 5544 S HALSTED ST 6711 S EVANS AVE 5133 S ABERDEEN ST 817 W 54TH PL | Owned by City | | RT-4 RS-3 RM-5 RS-3 RS-3 RT-4 RM-5 RS-3 RT-4 RM-5 RS-3 RS-3 C1-2 RS-3 B3-2 RS-3 B3-3 RT-4 RM-5 RS-3 B3-3 RT-4 RS-3 RS-3 RT-4 RS-3 RS-3 RS-3 RS-3 RS-3 RS-3 RS-3 RS-3 | 20 NEW CITY 20 NEW CITY 20 WASHINGTON PARK 20 GREATER GRAND CROSSING 20 NEW CITY 20 ENGLEWOOD 20 NEW CITY 20 ENGLEWOOD 20 WASHINGTON PARK 20 NEW CITY 20 WOODLAWN 20 WASHINGTON PARK 20 NEW CITY 20 WOODLAWN 20 WASHINGTON PARK 20 ENGLEWOOD 20 WOODLAWN 20 NEW CITY 20 NEW CITY 20 NEW CITY | Unverified Unverified Unverified Unverified Unverified Unverified Unverified Partially Verified Partially Verified Partially Verified Unverified | | |
| 20-08-404-011-0000 20-08-315-022-0000 20-15-109-051-0000 20-22-105-046-0000 20-09-316-013-0000 20-09-316-013-0000 20-113-037-0000 20-113-037-0000 20-09-314-005-0000 20-09-314-005-0000 20-09-112-002-0000 20-09-113-029-0000 20-08-123-031-0000 20-08-123-0000 20-08-123-0000 20-08-133-0000 20-15-113-027-0000 20-08-422-039-0000 20-08-422-039-0000 20-08-4303-031-0000 20-15-115-002-0000 20-17-207-021-0000 20-17-207-021-0000 20-18-402-0200000 20-08-402-020000000000000000000000000000 | 933 W 51ST ST 5343 S BISHOP ST 5644 S INDIANA AVE 6638 S MICHIGAN AVE 6638 S MICHIGAN AVE 5333 S HALSTED ST 330 W 58TH ST 722 W 51ST ST 6556 S UNION AVE 5724 S MICHIGAN AVE 728 W 54TH PL 5003 S HALSTED ST 1232 W 50TH ST 742 W 51ST ST 836 W 53RD PL 633 E 63RD ST 5726 S WABASH AVE 5342 S HALSTED ST 5726 S WABASH AVE 5342 S HALSTED ST 5726 S WABASH AVE 5343 K SHALSTED ST 57124 S LOOMIS BLVD 5709 S MICHIGAN AVE 5544 S HALSTED ST 6711 S EVANS AVE 5133 S ABERDEEN ST | Owned by City | | RT-4 RS-3 RS-3 RS-3 RS-3 RS-3 RS-3 RS-3 RS-3 | 20 NEW CITY 20 NEW CITY 20 WASHINGTON PARK 20 GREATER GRAND CROSSING 20 NEW CITY 20 ENGLEWOOD 20 NEW CITY 20 ENGLEWOOD 20 WASHINGTON PARK 20 NEW CITY 20 WOODLAWN 20 WASHINGTON PARK 20 NEW CITY 20 NEW CITY 20 WOODLAWN 20 TO NEW CITY 20 NEW CITY | Unverified Unverified Unverified Partially Verified Partially Verified Partially Verified Partially Verified Partially Verified Partially Verified Unverified Unverified Unverified Partially Verified Partially Verified Unverified Unverified Unverified Unverified Unverified Unverified Unverified Partially Verified Partially Verified Partially Verified Partially Verified | | |
| 20-08-404-011-0000 20-08-315-022-0000 20-12-109-051-0000 20-22-105-046-0000 20-09-316-013-0000 20-09-316-013-0000 20-09-113-037-0000 20-09-113-037-0000 20-09-112-002-0000 20-09-112-002-0000 20-08-123-031-0000 20-09-112-002-0000 20-08-20-0000 20-15-113-027-0000 20-15-113-027-0000 20-15-113-027-0000 20-15-113-027-0000 20-15-113-027-0000 20-15-115-0000 20-15-115-0000 20-15-115-0000 20-15-115-0000 20-17-270-021-0000 20-18-40-005-0000 20-08-402-020-0000 20-08-402-020-0000 | 933 W 51ST ST 5343 S BISHOP ST 5644 S INDIANA AVE 6638 S MICHIGAN AVE 6638 S MICHIGAN AVE 5330 W 58TH ST 722 W 51ST ST 722 W 51ST ST 6556 S UNION AVE 5724 S MICHIGAN AVE 728 W 54TH PL 5003 S HALSTED ST 1232 W 50TH ST 742 W 51ST ST 1232 W 50TH ST 742 W 51ST ST 836 W 53RD PL 633 E 63RD ST 5726 S WABASH AVE 5342 S HALSTED ST 5124 S LOOMIS BLVD 5709 S MICHIGAN AVE 5544 S HALSTED ST 6711 S EVANS AVE 5133 S ABERDEEN ST 817 W 54TH PL | Owned by City | | RT-4 RS-3 RM-5 RS-3 RS-3 RT-4 RM-5 RS-3 RT-4 RM-5 RS-3 RS-3 C1-2 RS-3 B3-2 RS-3 B3-3 RT-4 RM-5 RS-3 B3-3 RT-4 RS-3 RS-3 RT-4 RS-3 RS-3 RS-3 RS-3 RS-3 RS-3 RS-3 RS-3 | 20 NEW CITY 20 NEW CITY 20 WASHINGTON PARK 20 GREATER GRAND CROSSING 20 NEW CITY 20 ENGLEWOOD 20 NEW CITY 20 ENGLEWOOD 20 WASHINGTON PARK 20 NEW CITY 20 WOODLAWN 20 WASHINGTON PARK 20 NEW CITY 20 WOODLAWN 20 WASHINGTON PARK 20 ENGLEWOOD 20 WOODLAWN 20 NEW CITY 20 NEW CITY 20 NEW CITY | Unverified Unverified Unverified Unverified Unverified Unverified Unverified Partially Verified Partially Verified Partially Verified Unverified | | |
| 20-08-404-011-0000 20-08-315-022-0000 20-15-109-051-0000 20-22-105-046-0000 20-09-316-013-0000 20-09-316-013-0000 20-09-113-037-0000 20-09-113-037-0000 20-09-112-002-0000 20-09-113-029-0000 20-09-113-029-0000 20-08-123-031-0000 20-15-113-027-0000 20-15-113-027-0000 20-15-113-027-0000 20-15-115-002-0000 20-15-115-002-0000 20-15-115-002-0000 20-15-115-002-0000 20-18-003-0000 20-18-003-0000 20-18-003-0000 20-18-003-0000 20-08-402-020-0000 20-08-402-020-0000 20-08-402-020-0000 20-08-430-031-0000 20-15-310-002-0000 | 933 W 51ST ST 5343 S BISHOP ST 5644 S INDIANA AVE 6638 S MICHIGAN AVE 6638 S MICHIGAN AVE 5333 S HALSTED ST 722 W 51ST ST 6556 S UNION AVE 5724 S MICHIGAN AVE 728 W 54TH PL 5003 S HALSTED ST 1232 W 50TH ST 742 W 51ST ST 836 W 53RD PL 633 E 63RD ST 5726 S WABASH AVE 5342 S HALSTED ST 5726 S WABASH AVE 5342 S HALSTED ST 57124 S LOOMIS BLVD 5709 S MICHIGAN AVE 5544 S HALSTED ST 6711 S EVANIS AVE 5543 S ABERDEEN ST 817 W 54TH PL 5911 S WABASH AVE 5911 S WABASH AVE | Owned by City | | RT-4 RS-3 RS-3 RS-3 RS-3 RS-3 RS-3 RS-3 RS-3 | 20 NEW CITY 20 NEW CITY 20 WASHINGTON PARK 20 GREATER GRAND CROSSING 20 NEW CITY 20 ENGLEWOOD 20 NEW CITY 20 ENGLEWOOD 20 WASHINGTON PARK 20 NEW CITY 20 WOODLAWN 20 WASHINGTON PARK 20 NEW CITY 20 WOODLAWN 20 WASHINGTON PARK 20 ENGLEWOOD 20 WOODLAWN 20 NEW CITY 20 NEW CITY 20 WASHINGTON PARK 20 ENGLEWOOD 20 NEW CITY 20 WASHINGTON PARK 20 ENGLEWOOD | Unverified Unverified Unverified Partially Verified Partially Verified Partially Verified Partially Verified Partially Verified Partially Verified Unverified Unverified Unverified Partially Verified Partially Verified Partially Verified Unverified Partially Verified Partially Verified Partially Verified Partially Verified Partially Verified Partially Verified | | |
| 20-08-404-011-0000 20-08-315-022-0000 20-19-19-051-0000 20-22-105-046-0000 20-09-316-013-0000 20-09-316-013-0000 20-09-113-037-0000 20-09-113-037-0000 20-09-112-002-0000 20-09-112-002-0000 20-09-112-002-0000 20-09-113-029-0000 20-09-113-029-0000 20-19-09-109-0000 20-19-0000 20-19-0000 20-19-0000 20-19-0000 20-19-00000 20-19-0000 20-19-0000 20-19-0000 20-19-0000 20-19-0000 20-19-0000 20-19-0000 20-19-0000 20-19-10000 20-19-10000 20-19-10000 20-19-10000 20-19-10000 20-19-10000 20-19-10000 20-19-10000 20-19-10000 20-19-10000 20-19-10000 20-19-10000 20-19-10000 20-19-100000 20-19-100000 20-19-100000 20-19-100000 20-19-100000 | 933 W 51ST ST 5343 S BISHOP ST 5644 S INDIANA AVE 6638 S MICHIGAN AVE 5333 S HALSTED ST 330 W 58TH ST 722 W 51ST ST 6556 S UNION AVE 5724 S MICHIGAN AVE 728 W 54TH PL 5003 S HALSTED ST 1232 W 50TH ST 742 W 51ST ST 633 E 63RD ST 5726 S WABASH AVE 5342 S HALSTED ST 5124 S LOOMIS BLVD 5709 S MICHIGAN AVE 5709 S MICHIGAN AVE 5714 S WABASH AVE 5715 S WABASH AVE 5715 S WABASH AVE 5716 S WABASH AVE 5716 S WABASH AVE 5717 S MICHIGAN AVE 5718 S WABASH AVE | Owned by City | | RT-4 RS-3 RS-3 RS-3 RT-4 RM-5 RS-3 RT-4 RM-5 RS-3 RS-3 C1-2 RS-3 B3-2 RS-3 RT-4 C1-2 RT-4 RM-5 RS-3 RS-3 RT-4 RM-5 RS-3 RS-3 RT-4 RM-5 RS-3 RS-3 RS-3 RS-3 RS-3 RS-3 RS-3 RS-3 | 20 NEW CITY 20 NEW CITY 20 WASHINGTON PARK 20 GREATER GRAND CROSSING 20 NEW CITY 20 ENGLEWOOD 20 NEW CITY 20 ENGLEWOOD 20 WASHINGTON PARK 20 NEW CITY 20 WOODLAWN 20 WASHINGTON PARK 20 NEW CITY 20 WOODLAWN 20 NEW CITY | Unverified Unverified Unverified Unverified Unverified Unverified Partially Verified Partially Verified Partially Verified Unverified Partially Verified Partially Verified Unverified | | |
| 20-08-404-011-0000 20-08-315-022-0000 20-15-109-051-0000 20-22-105-046-0000 20-09-316-013-0000 20-09-316-013-0000 20-09-113-037-0000 20-09-113-037-0000 20-09-113-002-0000 20-09-113-029-0000 20-09-113-029-0000 20-08-123-031-0000 20-08-123-031-0000 20-15-113-027-0000 20-15-113-027-0000 20-15-115-022-0000 20-08-402-025-0000 20-15-109-0000 20-15-109-0000 20-15-109-0000 20-16-219-00000 20-16-219-00000 20-16-219-00000 20-16-219-00000 20-16-218-030-0000 20-16-218-030-0000 | 933 W 51ST ST 5343 S BISHOP ST 5644 S INDIANA AVE 6638 S MICHIGAN AVE 6638 S MICHIGAN AVE 5333 S HALSTED ST 722 W 51ST ST 722 W 51ST ST 722 W 51ST ST 6556 S UNION AVE 5724 S MICHIGAN AVE 728 W 54TH PL 5003 S HALSTED ST 1232 W 50TH ST 742 W 51ST ST 836 W 53RD PL 633 E 63RD ST 5726 S WABASH AVE 5342 S HALSTED ST 5124 S LOOMIS BLVD 5709 S MICHIGAN AVE 5343 S ABERDEEN ST 6711 S EVANS AVE 5153 S ABERDEEN ST 817 W 54TH PL 5829 S LA SALLE ST 5424 S HALSTED ST 5791 S WABASH AVE 5829 S LA SALLE ST 5444 S HALSTED ST 5714 S LABLE ST 5445 S LABLE ST 5446 S LA SALLE ST | Owned by City | | RT-4 RS-3 RS-3 RS-3 RS-3 RS-3 RS-3 RS-3 RS-3 | 20 NEW CITY 20 NEW CITY 20 WASHINGTON PARK 20 GREATER GRAND CROSSING 20 NEW CITY 20 ENGLEWOOD 20 NEW CITY 20 ENGLEWOOD 20 WASHINGTON PARK 20 NEW CITY 20 WOODLAWN 20 WASHINGTON PARK 20 NEW CITY | Unverified Unverified Unverified Unverified Unverified Unverified Unverified Partially Verified Partially Verified Partially Verified Unverified Unverified Unverified Unverified Partially Verified Partially Verified Partially Verified Unverified Unverified Unverified Unverified Unverified Unverified Unverified Partially Verified Partially Verified Partially Verified Unverified Partially Verified Unverified Partially Verified Unverified Unverified Partially Verified Partially Verified Partially Verified | | |
| 20-08-404-011-0000 20-08-315-022-0000 20-15-109-051-0000 20-22-105-046-0000 20-09-316-013-0000 20-09-316-013-0000 20-113-037-0000 20-113-037-0000 20-113-037-0000 20-09-314-005-0000 20-09-314-005-0000 20-09-314-029-0000 20-09-113-029-0000 20-08-123-031-0000 20-08-133-031-0000 20-15-113-027-0000 20-08-422-039-0000 20-15-115-002-0000 20-15-115-002-0000 20-15-115-002-0000 20-15-115-002-0000 20-15-115-002-0000 20-15-115-002-0000 20-15-115-002-0000 20-15-115-002-0000 20-15-115-002-0000 20-15-115-002-0000 20-15-115-002-0000 20-15-115-002-0000 20-16-219-025-0000 20-16-219-025-0000 20-16-218-030-0000 20-16-218-030-0000 20-16-218-030-0000 | 933 W 51ST ST 5343 S BISHOP ST 5644 S INDIANA AVE 6638 S MICHIGAN AVE 6638 S MICHIGAN AVE 5333 S HALSTED ST 722 W 51ST ST 6556 S UNION AVE 5724 S MICHIGAN AVE 728 W 54TH PL 5003 S HALSTED ST 1232 W 50TH ST 742 W 51ST ST 836 W 53RD PL 633 E 63RD ST 5726 S WABASH AVE 5342 S HALSTED ST 5726 S WABASH AVE 5342 S HALSTED ST 57124 S LOOMIS BLVD 5709 S MICHIGAN AVE 5544 S HALSTED ST 6711 S EVANS AVE 5153 S ABERDEEN ST 817 W 54TH PL 5911 S WABASH AVE 5829 S LA SALLE ST 5424 S HALSTED ST 5742 S LA SALLE ST 5740 S LA SALLE ST | Owned by City | | RT-4 RS-3 RS-3 RS-3 RS-3 RS-3 RS-3 RS-3 RS-3 | 20 NEW CITY 20 NEW CITY 20 WASHINGTON PARK 20 GREATER GRAND CROSSING 20 NEW CITY 20 ENGLEWOOD 20 NEW CITY 20 ENGLEWOOD 20 WASHINGTON PARK 20 NEW CITY 20 WOODLAWN 20 WASHINGTON PARK 20 NEW CITY 20 WOODLAWN 20 WASHINGTON PARK 20 ENGLEWOOD 20 WOODLAWN 20 NEW CITY 20 WASHINGTON PARK 20 ENGLEWOOD 20 NEW CITY 20 WASHINGTON PARK 20 ENGLEWOOD 20 NEW CITY 20 WASHINGTON PARK 20 ENGLEWOOD 20 NEW CITY 20 NEW CITY 20 WASHINGTON PARK 20 ENGLEWOOD 20 NEW CITY | Unverified Unverified Unverified Partially Verified Partially Verified Partially Verified Partially Verified Partially Verified Partially Verified Unverified Unverified Unverified Partially Verified Partially Verified Partially Verified Unverified Unverified Unverified Unverified Unverified Unverified Unverified Unverified Partially Verified Partially Verified Partially Verified Unverified Unverified Unverified Unverified Unverified Unverified Unverified Partially Verified Unverified | | |
| 20-08-404-011-0000 20-08-315-022-0000 20-19-19-051-0000 20-22-105-046-0000 20-09-316-013-0000 20-09-316-013-0000 20-09-113-037-0000 20-09-113-037-0000 20-09-113-037-0000 20-09-324-029-0000 20-09-113-031-0000 20-09-113-029-0000 20-09-113-029-0000 20-19-13-029-0000 20-19-13-029-0000 20-19-13-029-0000 20-19-13-029-0000 20-19-13-029-0000 20-19-19-029-0000 20-19-19-029-0000 20-19-09-09-0000 20-19-19-0000 20-19-19-0000 20-19-19-0000 20-19-19-0000 20-19-19-0000 20-19-19-0000 20-19-19-0000 20-16-19-025-0000 20-16-219-025-0000 20-08-428-048-0000 20-16-218-030-0000 20-16-218-030-0000 20-16-218-030-0000 20-16-218-030-0000 20-08-428-048-0000 20-16-218-030-00000 20-08-422-023-0000 20-08-422-023-0000 | 933 W 51ST ST 5343 S BISHOP ST 5644 S INDIANA AVE 6638 S MICHIGAN AVE 5333 S HALSTED ST 330 W 58TH ST 722 W 51ST ST 6556 S UNION AVE 5724 S MICHIGAN AVE 728 W 54TH PL 5003 S HALSTED ST 1232 W 50TH ST 742 W 51ST ST 1232 W 50TH ST 742 W 51ST ST 536 W 53RD PL 633 E 63RD ST 5726 S WABASH AVE 5342 S HALSTED ST 5124 S LOOMIS BLVD 5709 S MICHIGAN AVE 5749 S MICHIGAN AVE 5544 S HALSTED ST 6711 S EVANS AVE 5131 S WABASH AVE 5813 S ABERDEEN ST 817 W 54TH PL 5911 S WABASH AVE 5829 S LA SALLE ST 5424 S HALSTED ST 5740 S LA SALLE ST 5710 S LA SALLE ST 501 W 53RD PL | Owned by City | | RT-4 RS-3 RS-3 RS-3 RT-4 RM-5 RS-3 RT-4 RM-5 RS-3 RS-3 C1-2 RS-3 RS-3 RT-4 RM-5 RS-3 RS-3 RT-4 RM-5 RS-3 RS-3 RT-4 RM-5 RS-3 RS-3 RS-3 RS-3 RS-3 RS-3 RS-3 RS-3 | 20 NEW CITY 20 NEW CITY 20 WASHINGTON PARK 20 GREATER GRAND CROSSING 20 NEW CITY 20 ENGLEWOOD 20 NEW CITY 20 ENGLEWOOD 20 WASHINGTON PARK 20 NEW CITY 20 ENGLEWOOD | Unverified Unverified Unverified Unverified Unverified Unverified Partially Verified Partially Verified Partially Verified Unverified Unverified Unverified Unverified Unverified Unverified Unverified Partially Verified Partially Verified Partially Verified Unverified Unverified Unverified Unverified Unverified Partially Verified Partially Verified Partially Verified Partially Verified Unverified Unverified Unverified Unverified Unverified Unverified Partially Verified Unverified Unverified Unverified Unverified Unverified | | |
| 20-08-404-011-0000 20-08-315-022-0000 20-15-109-051-0000 20-22-105-046-0000 20-09-316-013-0000 20-09-316-013-0000 20-09-113-037-0000 20-09-113-037-0000 20-09-113-002-0000 20-09-112-002-0000 20-09-112-002-0000 20-09-113-029-0000 20-08-123-031-0000 20-08-123-031-0000 20-15-113-027-0000 20-15-113-027-0000 20-15-115-002-0000 20-15-115-002-0000 20-15-115-002-0000 20-16-219-0000 20-16-219-0000 20-16-219-0000 20-16-219-0000 20-16-218-030-0000 20-16-218-030-0000 20-16-218-030-0000 20-08-427-023-0000 20-08-427-023-0000 20-08-428-048-0000 20-16-218-030-0000 20-16-218-030-0000 20-08-427-023-0000 20-08-427-023-0000 20-08-427-023-0000 20-08-427-023-0000 20-08-427-023-0000 20-08-427-023-0000 20-08-427-023-0000 20-08-427-023-0000 20-08-427-023-0000 20-08-427-023-0000 20-08-427-023-0000 20-08-427-023-0000 20-08-427-023-0000 | 933 W 51ST ST 5343 S BISHOP ST 5644 S INDIANA AVE 6638 S MICHIGAN AVE 6638 S MICHIGAN AVE 5333 S HALSTED ST 722 W 51ST ST 6556 S UNION AVE 5724 S MICHIGAN AVE 728 W 54TH PL 5003 S HALSTED ST 1232 W 50TH ST 742 W 51ST ST 836 W 53RD PL 633 E 63RD ST 5726 S WABASH AVE 5342 S HALSTED ST 5124 S LOOMIS BLVD 5709 S MICHIGAN AVE 5342 S HALSTED ST 5143 S LOOMIS BLVD 5709 S MICHIGAN AVE 5343 S ABERDEEN ST 817 W 54TH PL 5911 S WABASH AVE 5829 S LA SALLE ST 5740 S LA SALLE ST 5740 S LA SALLE ST 501 W 54TH ST 815 W 53RD PL 5520 S EMERALD AVE | Owned by City | | RT-4 RS-3 RS-3 RS-3 RS-3 RS-3 RS-3 RS-3 RS-3 | 20 NEW CITY 20 NEW CITY 20 WASHINGTON PARK 20 GREATER GRAND CROSSING 20 NEW CITY 20 ENGLEWOOD 20 NEW CITY 20 ENGLEWOOD 20 WASHINGTON PARK 20 NEW CITY 20 WOODLAWN 20 WASHINGTON PARK 20 NEW CITY | Unverified Unverified Unverified Unverified Unverified Unverified Partially Verified Partially Verified Partially Verified Partially Verified Unverified Unverified Unverified Partially Verified Partially Verified Partially Verified Unverified Unverified Unverified Unverified Unverified Unverified Unverified Unverified Partially Verified Partially Verified Partially Verified Unverified Unverified Unverified Unverified Unverified Unverified Unverified Unverified Partially Verified Unverified Partially Verified Unverified Partially Verified Unverified Unverified Partially Verified Unverified Partially Verified Unverified Partially Verified Partially Verified | | |
| 20-08-404-011-0000 20-08-315-022-0000 20-19-19-051-0000 20-22-105-046-0000 20-09-316-013-0000 20-09-316-013-0000 20-09-113-037-0000 20-09-113-037-0000 20-09-113-037-0000 20-09-324-029-0000 20-09-113-031-0000 20-09-113-029-0000 20-09-113-029-0000 20-19-13-029-0000 20-19-13-029-0000 20-19-13-029-0000 20-19-13-029-0000 20-19-13-029-0000 20-19-19-029-0000 20-19-19-029-0000 20-19-09-09-0000 20-19-19-0000 20-19-19-0000 20-19-19-0000 20-19-19-0000 20-19-19-0000 20-19-19-0000 20-19-19-0000 20-16-19-025-0000 20-16-219-025-0000 20-08-428-048-0000 20-16-218-030-0000 20-16-218-030-0000 20-16-218-030-0000 20-16-218-030-0000 20-08-428-048-0000 20-16-218-030-00000 20-08-422-023-0000 20-08-422-023-0000 | 933 W 51ST ST 5343 S BISHOP ST 5644 S INDIANA AVE 6638 S MICHIGAN AVE 5333 S HALSTED ST 330 W 58TH ST 722 W 51ST ST 6556 S UNION AVE 5724 S MICHIGAN AVE 728 W 54TH PL 5003 S HALSTED ST 1232 W 50TH ST 742 W 51ST ST 1232 W 50TH ST 742 W 51ST ST 536 W 53RD PL 633 E 63RD ST 5726 S WABASH AVE 5342 S HALSTED ST 5124 S LOOMIS BLVD 5709 S MICHIGAN AVE 5749 S MICHIGAN AVE 5544 S HALSTED ST 6711 S EVANS AVE 5131 S WABASH AVE 5813 S ABERDEEN ST 817 W 54TH PL 5911 S WABASH AVE 5829 S LA SALLE ST 5424 S HALSTED ST 5740 S LA SALLE ST 5710 S LA SALLE ST 501 W 53RD PL | Owned by City | | RT-4 RS-3 RS-3 RS-3 RT-4 RM-5 RS-3 RT-4 RM-5 RS-3 RS-3 C1-2 RS-3 RS-3 RT-4 RM-5 RS-3 RS-3 RT-4 RM-5 RS-3 RS-3 RT-4 RM-5 RS-3 RS-3 RS-3 RS-3 RS-3 RS-3 RS-3 RS-3 | 20 NEW CITY 20 NEW CITY 20 WASHINGTON PARK 20 GREATER GRAND CROSSING 20 NEW CITY 20 ENGLEWOOD 20 NEW CITY 20 ENGLEWOOD 20 WASHINGTON PARK 20 NEW CITY 20 ENGLEWOOD | Unverified Unverified Unverified Unverified Unverified Unverified Partially Verified Partially Verified Partially Verified Unverified Unverified Unverified Unverified Unverified Unverified Unverified Partially Verified Partially Verified Partially Verified Unverified Unverified Unverified Unverified Unverified Partially Verified Partially Verified Partially Verified Partially Verified Unverified Unverified Unverified Unverified Unverified Unverified Partially Verified Unverified Unverified Unverified Unverified Unverified | | |
| 20-08-404-011-0000 20-08-315-022-0000 20-15-109-051-0000 20-22-105-046-0000 20-09-316-013-0000 20-09-316-013-0000 20-09-113-037-0000 20-09-113-037-0000 20-09-113-002-0000 20-09-112-002-0000 20-09-112-002-0000 20-09-113-029-0000 20-08-123-031-0000 20-08-123-031-0000 20-15-113-027-0000 20-15-113-027-0000 20-15-115-002-0000 20-15-115-002-0000 20-15-115-002-0000 20-16-219-0000 20-16-219-0000 20-16-219-0000 20-16-219-0000 20-16-218-030-0000 20-16-218-030-0000 20-16-218-030-0000 20-08-427-023-0000 20-08-427-023-0000 20-08-428-048-0000 20-16-218-030-0000 20-16-218-030-0000 20-08-427-023-0000 20-08-427-023-0000 20-08-427-023-0000 20-08-427-023-0000 20-08-427-023-0000 20-08-427-023-0000 20-08-427-023-0000 20-08-427-023-0000 20-08-427-023-0000 20-08-427-023-0000 20-08-427-023-0000 20-08-427-023-0000 20-08-427-023-0000 | 933 W 51ST ST 5343 S BISHOP ST 5644 S INDIANA AVE 6638 S MICHIGAN AVE 6638 S MICHIGAN AVE 5333 S HALSTED ST 722 W 51ST ST 6556 S UNION AVE 5724 S MICHIGAN AVE 728 W 54TH PL 5003 S HALSTED ST 1232 W 50TH ST 742 W 51ST ST 836 W 53RD PL 633 E 63RD ST 5726 S WABASH AVE 5342 S HALSTED ST 5124 S LOOMIS BLVD 5709 S MICHIGAN AVE 5342 S HALSTED ST 5143 S LOOMIS BLVD 5709 S MICHIGAN AVE 5343 S ABERDEEN ST 817 W 54TH PL 5911 S WABASH AVE 5829 S LA SALLE ST 5740 S LA SALLE ST 5740 S LA SALLE ST 501 W 54TH ST 815 W 53RD PL 5520 S EMERALD AVE | Owned by City | | RT-4 RS-3 RS-3 RS-3 RS-3 RS-3 RS-3 RS-3 RS-3 | 20 NEW CITY 20 NEW CITY 20 WASHINGTON PARK 20 GREATER GRAND CROSSING 20 NEW CITY 20 ENGLEWOOD 20 NEW CITY 20 ENGLEWOOD 20 WASHINGTON PARK 20 NEW CITY 20 WOODLAWN 20 WASHINGTON PARK 20 NEW CITY | Unverified Unverified Unverified Unverified Unverified Unverified Partially Verified Partially Verified Partially Verified Partially Verified Unverified Unverified Unverified Partially Verified Partially Verified Partially Verified Unverified Unverified Unverified Unverified Unverified Unverified Unverified Unverified Partially Verified Partially Verified Partially Verified Unverified Unverified Unverified Unverified Unverified Unverified Unverified Unverified Partially Verified Unverified Partially Verified Unverified Partially Verified Unverified Unverified Partially Verified Unverified Partially Verified Unverified | | |
| 20-08-404-011-0000 20-08-315-022-0000 20-19-19-051-0000 20-22-105-046-0000 20-09-316-013-0000 20-09-316-013-0000 20-09-113-037-0000 20-09-113-037-0000 20-09-113-037-0000 20-09-324-029-0000 20-09-312-002-0000 20-09-113-029-0000 20-09-113-029-0000 20-19-103-029-0000 20-19-103-029-0000 20-19-103-029-0000 20-19-103-029-0000 20-19-103-029-0000 20-19-103-029-0000 20-19-103-029-0000 20-19-103-029-0000 20-19-103-029-0000 20-19-103-029-0000 20-19-103-029-0000 20-19-207-021-0000 20-19-207-021-0000 20-18-301-002-0000 20-18-301-002-0000 20-18-301-002-0000 20-16-219-025-0000 20-16-219-025-0000 20-16-218-039-0000 20-16-218-039-0000 20-16-218-039-0000 20-16-218-039-0000 20-16-218-039-0000 20-16-218-039-0000 20-16-218-039-0000 20-08-427-023-0000 20-08-427-023-0000 20-08-314-033-0000 20-08-314-033-0000 20-08-314-033-0000 | 933 W 51ST ST 5343 S BISHOP ST 5644 S INDIANA AVE 6638 S MICHIGAN AVE 6638 S MICHIGAN AVE 5333 S HALSTED ST 722 W 51ST ST 6556 S UNION AVE 5724 S MICHIGAN AVE 728 W 54TH PL 5003 S HALSTED ST 1232 W 50TH ST 742 W 51ST ST 6736 S W 35RD PL 633 E 63RD ST 5726 S WABASH AVE 5342 S HALSTED ST 5124 S LOOMIS BLVD 5709 S MICHIGAN AVE 5709 S MICHIGAN AVE 5153 S ABERDEEN ST 817 W 54TH PL 5911 S WABASH AVE 5829 S LA SALLE ST 901 W 54TH ST 5740 S LA SALLE ST 901 W 54TH ST 815 W 53RD PL 5520 S EMERALD AVE 5536 S BISHOP ST 500 S S MERBALD AVE 5520 S EMERALD AVE 55316 S BISHOP ST 500 S S ABERDEEN ST | Owned by City | | RT-4 RS-3 RS-3 RS-3 RS-3 RS-3 RS-3 RS-3 RS-3 | 20 NEW CITY 20 NEW CITY 20 WASHINGTON PARK 20 GREATER GRAND CROSSING 20 NEW CITY 20 ENGLEWOOD 20 NEW CITY 20 ENGLEWOOD 20 NEW CITY 20 WASHINGTON PARK 20 ENGLEWOOD 20 WOODLAWN 20 NEW CITY 20 ENGLEWOOD 20 NEW CITY 20 ENGLEWOOD 20 NEW CITY 20 NEW CITY 20 ENGLEWOOD 20 NEW CITY | Unverified Unverified Unverified Unverified Unverified Unverified Partially Verified Partially Verified Partially Verified Unverified Unverified Unverified Unverified Unverified Unverified Unverified Partially Verified Partially Verified Partially Verified Unverified Unverified Unverified Unverified Unverified Partially Verified Partially Verified Partially Verified Partially Verified Unverified Unverified Unverified Unverified Unverified Unverified Unverified Partially Verified Unverified Partially Verified Unverified Unverified Partially Verified Partially Verified Partially Verified Partially Verified | | |
| 20-08-404-011-0000 20-08-315-022-0000 20-15-109-051-0000 20-22-105-046-0000 20-09-316-013-0000 20-09-316-013-0000 20-09-113-037-0000 20-09-113-037-0000 20-09-113-002-0000 20-09-324-029-0000 20-09-112-002-0000 20-09-113-029-0000 20-09-113-029-0000 20-08-123-031-0000 20-15-113-022-0000 20-15-113-027-0000 20-15-115-022-0000 20-15-115-002-0000 20-15-115-002-0000 20-16-219-025-0000 20-08-402-025-0000 20-08-402-025-0000 20-08-402-025-0000 20-16-218-030-0000 20-16-219-025-0000 20-08-422-023-0000 20-08-422-023-0000 20-08-422-023-0000 20-08-422-023-0000 20-08-423-031-0000 20-08-423-031-0000 20-08-423-031-0000 20-08-423-031-0000 20-08-423-031-0000 20-08-423-031-0000 20-08-423-031-0000 20-08-423-031-0000 | 933 W 51ST ST 5343 S BISHOP ST 5644 S INDIANA AVE 6638 S MICHIGAN AVE 6638 S MICHIGAN AVE 5333 S HALSTED ST 722 W 51ST ST 722 W 51ST ST 722 W 51ST ST 6556 S UNION AVE 5724 S MICHIGAN AVE 728 W 54TH PL 5003 S HALSTED ST 1232 W 50TH ST 742 W 51ST ST 836 W 53RD PL 6338 E 63RD ST 5726 S WABASH AVE 5342 S HALSTED ST 5124 S LOOMIS BLVD 5709 S MICHIGAN AVE 5342 S HALSTED ST 5141 S EVANS AVE 5153 S ABERDEEN ST 817 W 54TH PL 5829 S LA SALLE ST 501 W 54TH ST 818 W 54TH ST 819 S LA SALLE ST 501 W 54TH ST 815 W 53RD PL 5520 S EMERALD AVE 5316 S BISHOP ST 500S S ABERDEEN ST 815 W 53RD PL 5520 S EMERALD AVE 5316 S BISHOP ST 500S S ABERDEEN ST 5145 S LAFLIN ST | Owned by City | | RT-4 RS-3 RS-3 RS-3 RS-3 RS-3 RS-3 RS-3 RS-3 | 20 NEW CITY 20 NEW CITY 20 NASHINGTON PARK 20 GREATER GRAND CROSSING 20 NEW CITY 20 ENGLEWOOD 20 NEW CITY 20 ENGLEWOOD 20 NEW CITY 20 ENGLEWOOD 20 NEW CITY 20 WASHINGTON PARK 20 NEW CITY 20 WASHINGTON PARK 20 ENGLEWOOD 20 WOODLAWN 20 NEW CITY 20 ENGLEWOOD 20 NEW CITY | Unverified Unverified Unverified Unverified Unverified Partially Verified Partially Verified Partially Verified Partially Verified Unverified Unverified Unverified Unverified Unverified Partially Verified Partially Verified Unverified Unverified Unverified Unverified Unverified Unverified Unverified Unverified Partially Verified Partially Verified Partially Verified Unverified Unverified Unverified Unverified Unverified Partially Verified Partially Verified Unverified Partially Verified Unverified Unverified Unverified Unverified Unverified Unverified Unverified Partially Verified Unverified Unverified Unverified Unverified | | |
| 20-08-404-011-0000 20-08-315-022-0000 20-10-15-109-051-0000 20-10-15-109-051-0000 20-09-316-013-0000 20-09-316-013-0000 20-09-113-037-0000 20-113-039-0000 20-15-114-003-0000 20-09-324-029-0000 20-08-123-031-0000 20-09-113-029-0000 20-08-123-031-0000 20-08-123-031-0000 20-15-113-027-0000 20-15-113-027-0000 20-15-113-027-0000 20-15-113-027-0000 20-15-113-0000 20-15-113-0000 20-15-113-0000 20-15-113-0000 20-15-113-0000 20-15-113-0000 20-15-113-0000 20-15-113-0000 20-15-113-0000 20-15-113-0000 20-15-113-000000 20-16-218-030-0000 20-08-428-048-0000 20-16-218-030-0000 20-08-422-023-0000 20-08-422-023-0000 20-08-421-033-0000 20-08-216-003-0000 20-08-216-003-0000 20-08-216-003-0000 20-08-216-003-0000 20-08-216-003-0000 20-08-216-003-0000 20-08-216-003-0000 20-08-216-003-0000 20-08-30-0000 20-08-30-0000 20-08-316-033-0000 | 933 W 51ST ST 5343 S BISHOP ST 5644 S INDIANA AVE 6638 S MICHIGAN AVE 6638 S MICHIGAN AVE 5330 W 58TH ST 722 W 51ST ST 722 W 51ST ST 6556 S UNION AVE 5724 S MICHIGAN AVE 728 W 54TH PL 5003 S HALSTED ST 1232 W 50TH ST 742 W 51ST ST 836 W 53RD PL 633 E 63RD ST 5726 S WABASH AVE 5342 S HALSTED ST 5124 S LOOMIS BLVD 5709 S MICHIGAN AVE 5544 S HALSTED ST 5124 S LOOMIS BLVD 5709 S MICHIGAN AVE 5544 S HALSTED ST 6711 S EVANS AVE 55135 A ABROĐEN ST 817 W 54TH PL 5911 S WABASH AVE 5912 S WABASH AVE 5929 S LA SALLE ST 5424 S HALSTED ST 5740 S LA SALLE ST 510 U W 54TH ST 815 W 53RD PL 5520 S EMERALD AVE 5316 S BISHOP ST 5005 S ABERDEEN ST 5145 S LAFLIN ST 50330 S EMERALD AVE | Owned by City | | RT-4 RS-3 RS-3 RS-3 RS-3 RT-4 RM-5 RS-3 RS-3 RT-4 RM-5 RS-3 B3-2 RS-3 RT-4 RM-5 RS-3 B3-2 RS-3 RS-3 RS-3 RS-3 RS-3 RS-3 RS-3 RS-3 | 20 NEW CITY 20 NEW CITY 20 WASHINGTON PARK 20 GREATER GRAND CROSSING 20 NEW CITY 20 ENGLEWOOD 20 NEW CITY 20 ENGLEWOOD 20 WASHINGTON PARK 20 NEW CITY | Unverified Unverified Unverified Unverified Unverified Unverified Unverified Partially Verified Partially Verified Partially Verified Unverified Unverified Unverified Unverified Unverified Partially Verified Partially Verified Partially Verified Partially Verified Unverified | | |
| 20-08-404-011-0000 20-08-315-022-0000 20-15-109-051-0000 20-22-105-046-0000 20-09-316-013-0000 20-09-316-013-0000 20-09-113-037-0000 20-09-113-037-0000 20-09-324-029-0000 20-09-324-029-0000 20-09-112-002-0000 20-09-113-029-0000 20-09-113-029-0000 20-15-113-029-0000 20-15-113-027-0000 20-15-113-027-0000 20-15-113-027-0000 20-15-113-027-0000 20-15-113-027-0000 20-15-301-0000 20-15-301-0000 20-15-301-0000 20-16-218-030-0000 20-16-218-030-0000 20-16-218-030-0000 20-16-218-030-0000 20-16-218-030-0000 20-16-218-030-0000 20-16-218-030-0000 20-16-218-030-0000 20-08-427-023-0000 20-08-427-023-0000 20-08-314-033-0000 20-08-314-033-0000 20-08-316-033-0000 20-08-316-033-0000 20-08-316-033-0000 20-08-316-033-0000 20-08-316-033-0000 20-08-316-033-0000 20-08-316-033-0000 | 933 W 51ST ST 5343 S BISHOP ST 5644 S INDIANA AVE 6638 S MICHIGAN AVE 5333 S HALSTED ST 330 W 58TH ST 722 W 51ST ST 6556 S UNION AVE 5724 S MICHIGAN AVE 728 W 54TH PL 5003 S HALSTED ST 1232 W 50TH ST 742 W 51ST ST 6736 S W 35RD PL 633 E 63RD ST 5726 S WABASH AVE 5342 S HALSTED ST 5124 S LOOMIS BLVD 5709 S MICHIGAN AVE 5709 S MICHIGAN AVE 5153 S ABERDEEN ST 817 W 54TH PL 5911 S WABASH AVE 5829 S LA SALLE ST 901 W 54TH ST 5740 S LA SALLE ST 901 W 54TH ST 815 W 53RD PL 5520 S EMERALD AVE 5316 S BISHOP ST 500 S ABERDEEN ST 815 W 53RD PL 5520 S EMERALD AVE 5316 S BISHOP ST 500 S ABERDEEN ST 5145 S LAFLIN ST 5330 S EMERALD AVE 5330 S EMERALD AVE 5330 S ABERDEEN ST | Owned by City | | RT-4 RS-3 RS-3 RS-3 RS-3 RS-3 RS-3 RS-3 RS-3 | 20 NEW CITY 20 NEW CITY 20 WASHINGTON PARK 20 GREATER GRAND CROSSING 20 NEW CITY 20 ENGLEWOOD 20 NEW CITY 20 ENGLEWOOD 20 NEW CITY 20 WOODLAWN 20 WASHINGTON PARK 20 NEW CITY 20 NEW CITY 20 NEW CITY 20 NEW CITY 20 WASHINGTON PARK 20 ENGLEWOOD 20 WOODLAWN 20 NEW CITY 20 WASHINGTON PARK 20 ENGLEWOOD 20 WOODLAWN 20 NEW CITY 20 NEW CITY 20 NEW CITY 20 NEW CITY 20 ENGLEWOOD 20 NEW CITY | Unverified Unverified Unverified Unverified Unverified Unverified Partially Verified Partially Verified Partially Verified Partially Verified Unverified Partially Verified Partially Verified Partially Verified Partially Verified Unverified | | |
| 20-08-404-011-0000 20-08-315-022-0000 20-15-109-051-0000 20-22-105-046-0000 20-09-316-013-0000 20-09-316-013-0000 20-09-113-037-0000 20-09-113-037-0000 20-09-113-002-0000 20-09-113-002-0000 20-09-113-022-0000 20-09-113-022-0000 20-08-123-031-0000 20-08-123-031-0000 20-15-113-022-0000 20-15-113-022-0000 20-15-113-022-0000 20-15-115-002-0000 20-15-115-002-0000 20-15-115-002-0000 20-16-219-025-0000 20-08-402-025-0000 20-08-402-025-0000 20-08-402-025-0000 20-08-402-025-0000 20-08-402-025-0000 20-08-410-031-0000 20-16-219-025-0000 20-08-428-048-0000 20-08-428-048-0000 20-08-428-048-0000 20-08-428-048-0000 20-08-314-033-00000 20-08-316-033-00000 20-08-316-033-00000 20-08-417-003-00000 20-08-417-003-00000 20-08-417-003-00000 20-08-417-003-00000 20-08-417-003-00000 20-08-417-003-00000 20-08-417-003-00000 | 933 W 51ST ST 5343 S BISHOP ST 5644 S INDIANA AVE 6638 S MICHIGAN AVE 6638 S MICHIGAN AVE 5333 S HALSTED ST 722 W 51ST ST 722 W 51ST ST 722 W 51ST ST 725 S UNION AVE 5724 S MICHIGAN AVE 728 W 54TH PL 5003 S HALSTED ST 1232 W 50TH ST 742 W 51ST ST 836 W 53RD PL 633 E 63RD ST 5726 S WABASH AVE 5342 S HALSTED ST 5124 S LOOMIS BLVD 5709 S MICHIGAN AVE 5342 S HALSTED ST 5141 S EVANS AVE 5153 S ABERDEEN ST 817 W 54TH PL 5829 S LA SALLE ST 501 W 54TH ST 818 W 53RD PL 5829 S LA SALLE ST 501 S SALLE ST 514 S LA SALLE ST 515 S SALLE ST 514 S LA SALLE ST 515 S SALLE ST 515 S SALLE ST 514 S LA SALLE ST 515 S SALLE ST | Owned by City | | RT-4 RS-3 RS-3 RS-3 RS-3 RS-3 RS-3 RS-3 RS-3 | 20 NEW CITY 20 NEW CITY 20 WASHINGTON PARK 20 GREATER GRAND CROSSING 20 NEW CITY 20 ENGLEWOOD 20 NEW CITY 20 ENGLEWOOD 20 WASHINGTON PARK 20 NEW CITY 20 WOODLAWN 20 WASHINGTON PARK 20 NEW CITY 20 WOODLAWN 20 WASHINGTON PARK 20 ENGLEWOOD 20 WOODLAWN 20 NEW CITY | Unverified Unverified Unverified Unverified Unverified Partially Verified Partially Verified Partially Verified Partially Verified Unverified Partially Verified Partially Verified Partially Verified Unverified | | |
| 20-08-404-011-0000 20-08-315-022-0000 20-19-19-051-0000 20-19-19-051-0000 20-19-19-061-0000 20-09-316-013-0000 20-09-316-013-0000 20-09-113-037-0000 20-19-114-003-0000 20-09-113-003-0000 20-09-113-002-0000 20-09-113-002-0000 20-09-113-029-0000 20-08-123-031-0000 20-09-113-029-0000 20-113-029-0000 20-113-029-0000 20-113-029-0000 20-18-113-027-0000 20-18-113-027-0000 20-18-113-027-0000 20-18-113-027-0000 20-18-113-027-0000 20-18-113-027-0000 20-18-113-027-0000 20-18-303-031-0000 20-18-303-031-0000 20-18-303-031-0000 20-18-301-002-0000 20-18-301-002-0000 20-18-301-002-0000 20-18-218-038-0000 20-18-218-038-0000 20-18-218-038-0000 20-08-418-038-0000 20-08-316-033-0000 20-08-316-033-0000 20-08-316-033-0000 20-08-316-033-0000 20-08-316-033-0000 20-08-417-003-0000 20-08-417-003-0000 20-08-405-006-0000 20-16-605-042-0000 | 933 W 51ST ST 5343 S BISHOP ST 5644 S INDIANA AVE 6638 S MICHIGAN AVE 5333 S HALSTED ST 330 W 58TH ST 722 W 51ST ST 6556 S UNION AVE 5724 S MICHIGAN AVE 5724 S MICHIGAN AVE 728 W 54TH PL 5003 S HALSTED ST 1232 W 50TH ST 742 W 51ST ST 836 W 53RD PL 633 E 63RD ST 5726 S WABASH AVE 5342 S HALSTED ST 5124 S LOOMIS BLVD 5709 S MICHIGAN AVE 5544 S HALSTED ST 6711 S EVANS AVE 5544 S HALSTED ST 6711 S EVANS AVE 5544 S HALSTED ST 5740 S LA SALLE ST 512 S SABERDEEN ST 815 W 53RD PL 5520 S EMERALD AVE 5316 S BISHOP ST 5005 S ABERDEEN ST 5145 S LAFLIN ST 5330 S EMERALD AVE 5305 S ABERDEEN ST 5145 S LAFLIN ST 5330 S EMERALD AVE 5305 S ABERDEEN ST 5145 S LAFLIN ST 5330 S EMERALD AVE 5305 S ABERDEEN ST 5145 S LAFLIN ST 5330 S EMERALD AVE 5305 S ABERDEEN ST 5145 S LAFLIN ST 5330 S EMERALD AVE 5305 S ABERDEEN ST 5145 S LAFLIN ST 5330 S EMERALD AVE 5305 S ABERDEEN ST 5145 S LAFLIN ST 5330 S EMERALD AVE 5305 S ABERDEEN ST 5145 S LAFLIN ST 5322 S LAFAVETTE AVE | Owned by City | | RT-4 RS-3 RS-3 RS-3 RT-4 RM-5 RS-3 RS-3 RT-4 RM-5 RS-3 B3-2 RS-3 B3-3 RT-4 RM-5 RS-3 B3-2 RS-3 RS-3 RS-3 RS-3 RS-3 RS-3 RS-3 RS-3 | 20 NEW CITY 20 NEW CITY 20 WASHINGTON PARK 20 GREATER GRAND CROSSING 20 NEW CITY 20 ENGLEWOOD 20 NEW CITY 20 ENGLEWOOD 20 WASHINGTON PARK 20 NEW CITY | Unverified Unverified Unverified Unverified Unverified Unverified Unverified Partially Verified Partially Verified Partially Verified Unverified Unverified Unverified Unverified Unverified Unverified Partially Verified Partially Verified Partially Verified Unverified Unverified Unverified Unverified Unverified Partially Verified Partially Verified Partially Verified Partially Verified Unverified | | |
| 20-08-404-011-0000 20-08-315-022-0000 20-15-109-051-0000 20-22-105-046-0000 20-09-316-013-0000 20-09-316-013-0000 20-09-113-037-0000 20-09-113-037-0000 20-09-113-002-0000 20-09-113-002-0000 20-09-113-022-0000 20-09-113-022-0000 20-08-123-031-0000 20-08-123-031-0000 20-15-113-022-0000 20-15-113-022-0000 20-15-113-022-0000 20-15-115-002-0000 20-15-115-002-0000 20-15-115-002-0000 20-16-219-025-0000 20-08-402-025-0000 20-08-402-025-0000 20-08-402-025-0000 20-08-402-025-0000 20-08-402-025-0000 20-08-410-031-0000 20-16-219-025-0000 20-08-428-048-0000 20-08-428-048-0000 20-08-428-048-0000 20-08-428-048-0000 20-08-314-033-00000 20-08-316-033-00000 20-08-316-033-00000 20-08-417-003-00000 20-08-417-003-00000 20-08-417-003-00000 20-08-417-003-00000 20-08-417-003-00000 20-08-417-003-00000 20-08-417-003-00000 | 933 W 51ST ST 5343 S BISHOP ST 5644 S INDIANA AVE 6638 S MICHIGAN AVE 6638 S MICHIGAN AVE 5333 S HALSTED ST 722 W 51ST ST 722 W 51ST ST 722 W 51ST ST 725 S UNION AVE 5724 S MICHIGAN AVE 728 W 54TH PL 5003 S HALSTED ST 1232 W 50TH ST 742 W 51ST ST 836 W 53RD PL 633 E 63RD ST 5726 S WABASH AVE 5342 S HALSTED ST 5124 S LOOMIS BLVD 5709 S MICHIGAN AVE 5342 S HALSTED ST 5141 S EVANS AVE 5153 S ABERDEEN ST 817 W 54TH PL 5829 S LA SALLE ST 501 W 54TH ST 818 W 53RD PL 5829 S LA SALLE ST 501 S SALLE ST 514 S LA SALLE ST 515 S SALLE ST 514 S LA SALLE ST 515 S SALLE ST 515 S SALLE ST 514 S LA SALLE ST 515 S SALLE ST | Owned by City | | RT-4 RS-3 RS-3 RS-3 RS-3 RS-3 RS-3 RS-3 RS-3 | 20 NEW CITY 20 NEW CITY 20 WASHINGTON PARK 20 GREATER GRAND CROSSING 20 NEW CITY 20 ENGLEWOOD 20 NEW CITY 20 ENGLEWOOD 20 WASHINGTON PARK 20 NEW CITY 20 WOODLAWN 20 WASHINGTON PARK 20 NEW CITY 20 WOODLAWN 20 WASHINGTON PARK 20 ENGLEWOOD 20 WOODLAWN 20 NEW CITY | Unverified Unverified Unverified Unverified Unverified Partially Verified Partially Verified Partially Verified Partially Verified Unverified Partially Verified Partially Verified Partially Verified Unverified | | |
| 20-08-404-011-0000 20-08-315-022-0000 20-19-19-051-0000 20-19-19-051-0000 20-19-19-061-0000 20-09-316-013-0000 20-09-316-013-0000 20-09-113-037-0000 20-19-114-003-0000 20-09-113-003-0000 20-09-113-002-0000 20-09-113-002-0000 20-09-113-029-0000 20-08-123-031-0000 20-09-113-029-0000 20-113-029-0000 20-113-029-0000 20-113-029-0000 20-18-113-027-0000 20-18-113-027-0000 20-18-113-027-0000 20-18-113-027-0000 20-18-113-027-0000 20-18-113-027-0000 20-18-113-027-0000 20-18-303-031-0000 20-18-303-031-0000 20-18-303-031-0000 20-18-301-002-0000 20-18-301-002-0000 20-18-301-002-0000 20-18-218-038-0000 20-18-218-038-0000 20-18-218-038-0000 20-08-418-038-0000 20-08-316-033-0000 20-08-316-033-0000 20-08-316-033-0000 20-08-316-033-0000 20-08-316-033-0000 20-08-417-003-0000 20-08-417-003-0000 20-08-405-006-0000 20-16-605-042-0000 | 933 W 51ST ST 5343 S BISHOP ST 5644 S INDIANA AVE 6638 S MICHIGAN AVE 5333 S HALSTED ST 330 W 58TH ST 722 W 51ST ST 6556 S UNION AVE 5724 S MICHIGAN AVE 5724 S MICHIGAN AVE 728 W 54TH PL 5003 S HALSTED ST 1232 W 50TH ST 742 W 51ST ST 836 W 53RD PL 633 E 63RD ST 5726 S WABASH AVE 5342 S HALSTED ST 5124 S LOOMIS BLVD 5709 S MICHIGAN AVE 5544 S HALSTED ST 6711 S EVANS AVE 5544 S HALSTED ST 6711 S EVANS AVE 5544 S HALSTED ST 5740 S LA SALLE ST 512 S SABERDEEN ST 815 W 53RD PL 5520 S EMERALD AVE 5316 S BISHOP ST 5005 S ABERDEEN ST 5145 S LAFLIN ST 5330 S EMERALD AVE 5305 S ABERDEEN ST 5145 S LAFLIN ST 5330 S EMERALD AVE 5305 S ABERDEEN ST 5145 S LAFLIN ST 5330 S EMERALD AVE 5305 S ABERDEEN ST 5145 S LAFLIN ST 5330 S EMERALD AVE 5305 S ABERDEEN ST 5145 S LAFLIN ST 5330 S EMERALD AVE 5305 S ABERDEEN ST 5145 S LAFLIN ST 5330 S EMERALD AVE 5305 S ABERDEEN ST 5145 S LAFLIN ST 5330 S EMERALD AVE 5305 S ABERDEEN ST 5145 S LAFLIN ST 5322 S LAFAVETTE AVE | Owned by City | | RT-4 RS-3 RS-3 RS-3 RT-4 RM-5 RS-3 RS-3 RT-4 RM-5 RS-3 B3-2 RS-3 B3-3 RT-4 RM-5 RS-3 B3-2 RS-3 RS-3 RS-3 RS-3 RS-3 RS-3 RS-3 RS-3 | 20 NEW CITY 20 NEW CITY 20 WASHINGTON PARK 20 GREATER GRAND CROSSING 20 NEW CITY 20 ENGLEWOOD 20 NEW CITY 20 ENGLEWOOD 20 WASHINGTON PARK 20 NEW CITY | Unverified Unverified Unverified Unverified Unverified Unverified Unverified Partially Verified Partially Verified Partially Verified Unverified Unverified Unverified Unverified Unverified Unverified Partially Verified Partially Verified Partially Verified Unverified Unverified Unverified Unverified Unverified Partially Verified Partially Verified Partially Verified Partially Verified Unverified | | |
| 20-08-404-011-0000 20-08-315-022-0000 20-15-109-051-0000 20-12-105-046-0000 20-09-316-013-0000 20-113-033-0000 20-113-033-0000 20-114-003-0000 20-09-113-003-0000 20-09-113-002-0000 20-09-113-029-0000 20-09-113-029-0000 20-08-123-031-0000 20-08-123-031-0000 20-15-113-029-0000 20-15-113-029-0000 20-15-113-029-0000 20-15-115-002-0000 20-15-115-002-0000 20-15-115-002-0000 20-16-219-025-0000 20-08-402-025-0000 20-08-402-025-0000 20-08-402-025-0000 20-08-402-025-0000 20-08-402-025-0000 20-08-402-025-0000 20-08-419-035-0000 20-08-419-035-0000 20-08-419-035-0000 20-08-419-035-0000 20-08-316-033-0000 20-08-316-033-0000 20-08-417-003-0000 20-08-417-003-0000 20-08-417-003-0000 20-08-417-003-0000 20-08-417-003-0000 20-08-417-003-0000 20-08-417-003-0000 20-08-417-003-0000 20-08-413-036-0000 20-08-413-036-0000 20-08-313-036-0000 20-08-313-036-0000 | 933 W 51ST ST 5343 S BISHOP ST 5644 S INDIANA AVE 6638 S MICHIGAN AVE 6638 S MICHIGAN AVE 5333 S HALSTED ST 722 W 51ST ST 722 W 51ST ST 722 W 51ST ST 722 W 51ST ST 723 W 54TH PL 5003 S HALSTED ST 1232 W 50TH ST 742 W 51ST ST 836 W 53RD PL 6338 E 63RD ST 5726 S WABASH AVE 5342 S HALSTED ST 1243 L 00MIS BLVD 5709 S MICHIGAN AVE 5342 S HALSTED ST 5124 S LOOMIS BLVD 5709 S MICHIGAN AVE 5343 S ABERDEEN ST 817 W 54TH PL 5113 S ABERDEEN ST 817 W 54TH PL 522 S LA SALLE ST 5424 S HALSTED ST 5424 S HALSTED ST 5436 S LA SALLE ST 5445 S LA SALLE ST 501 W 54TH ST 815 W 53RD PL 5320 S EMERALD AVE 5316 S BISHOP ST 500S S ABERDEEN ST 5145 S LAFLIN ST 5330 S EMERALD AVE 5330 S LAFLIN ST 5330 S EMERALD AVE 5330 S LAFLIN ST 5322 S LAFAIN ST 5330 S LAFLIN ST 5330 S LAFLIN ST 5330 S LAFLIN ST 5330 S LAFLIN ST 5344 S UNION AVE | Owned by City | | RT-4 RS-3 RS-3 RS-3 RS-3 RS-3 RS-3 RS-3 RS-3 | 20 NEW CITY 20 NEW CITY 20 WASHINGTON PARK 20 GREATER GRAND CROSSING 20 NEW CITY 20 ENGLEWOOD 20 NEW CITY 20 ENGLEWOOD 20 WASHINGTON PARK 20 NEW CITY 20 WOODLAWN 20 WASHINGTON PARK 20 NEW CITY 20 WOODLAWN 20 WASHINGTON PARK 20 ENGLEWOOD 20 WOODLAWN 20 NEW CITY 20 NEW CI | Unverified Unverified Unverified Unverified Partially Verified Partially Verified Partially Verified Partially Verified Partially Verified Partially Verified Unverified Unverified Unverified Unverified Partially Verified Partially Verified Unverified Unverified Unverified Unverified Unverified Unverified Unverified Partially Verified Partially Verified Partially Verified Unverified Partially Verified | | |
| 20-08-404-011-0000 20-08-315-022-0000 20-10-15-109-051-0000 20-10-15-109-051-0000 20-09-316-013-0000 20-09-316-013-0000 20-09-113-037-0000 20-09-113-037-0000 20-09-113-037-0000 20-09-113-002-0000 20-09-113-002-0000 20-09-113-002-0000 20-09-113-002-0000 20-09-113-002-0000 20-113-002-0000 20-113-002-0000 20-113-002-0000 20-113-002-0000 20-113-002-0000 20-113-002-0000 20-113-002-0000 20-113-002-0000 20-113-002-0000 20-113-002-0000 20-113-002-0000 20-113-002-0000 20-113-002-0000 20-113-002-0000 20-113-002-0000 20-113-002-0000 20-113-002-0000 20-113-002-0000 20-113-002-0000 20-113-002-0000 20-113-003-0000 20-113-003-0000 20-113-003-0000 20-113-003-0000 20-08-113-003-0000 20-08-113-003-0000 20-08-113-003-0000 20-08-117-003-0000 20-08-117-003-0000 20-08-117-003-0000 20-08-117-003-0000 20-08-118-003-0000 20-08-113-036-0000 20-08-113-036-0000 20-16-113-036-0000 20-16-113-036-0000 20-16-113-036-0000 20-16-113-036-0000 | 933 W 51ST ST 5343 S BISHOP ST 5644 S INDIANA AVE 6638 S MICHIGAN AVE 5333 S HALSTED ST 330 W 58TH ST 722 W 51ST ST 6556 S UNION AVE 5724 S MICHIGAN AVE 5724 S MICHIGAN AVE 728 W 54TH PL 5003 S HALSTED ST 1232 W 50TH ST 742 W 51ST ST 1232 W 50TH ST 742 W 51ST ST 836 W 53RD PL 633 E 63RD ST 5726 S WABASH AVE 5342 S HALSTED ST 5726 S WABASH AVE 5342 S HALSTED ST 5124 S LOOMIS BLVD 5709 S MICHIGAN AVE 5544 S HALSTED ST 6711 S EVANS AVE 5153 S ABERDEEN ST 817 W 54TH PL 5911 S WABASH AVE 5829 S LA SALLE ST 5424 S HALSTED ST 5740 S LA SALLE ST 901 W 54TH ST 815 W 53RD PL 5520 S EMERALD AVE 5305 S ABERDEEN ST 5145 S LAFLIN ST 5153 S ABERDEEN ST 5145 S LAFLIN ST 5150 S SABERDEEN ST 5145 S LAFLIN ST 5150 S ABERDEEN ST 5145 S LAFLIN ST 5005 S ABERDEEN ST 5145 S LAFLIN ST 5303 S EMERALD AVE 5305 S ABERDEEN ST 5445 W 51ST ST 5922 S LAFAVETTE AVE 5330 S LAFLIN ST 5744 S UNION AVE | Owned by City | | RT-4 RS-3 RS-3 RS-3 RT-4 RM-5 RS-3 RS-3 RT-4 RM-5 RS-3 B3-2 RS-3 C1-2 RT-4 RM-5 RS-3 B3-2 RS-3 RS-3 RS-3 RS-3 RS-3 RS-3 RS-3 RS-3 | 20 NEW CITY 20 NEW CITY 20 WASHINGTON PARK 20 GREATER GRAND CROSSING 20 NEW CITY 20 ENGLEWOOD 20 NEW CITY 20 ENGLEWOOD 20 WASHINGTON PARK 20 NEW CITY 20 WOODLAWN 20 WASHINGTON PARK 20 NEW CITY 20 NE | Unverified Unverified Unverified Unverified Unverified Unverified Partially Verified Partially Verified Partially Verified Unverified Unverified Unverified Unverified Unverified Unverified Unverified Partially Verified Partially Verified Partially Verified Unverified Unverified Unverified Unverified Unverified Unverified Unverified Partially Verified Partially Verified Partially Verified Unverified Partially Verified Partially Verified Partially Verified | | |
| 20-08-404-011-0000 20-08-315-022-0000 20-15-109-051-0000 20-15-109-051-0000 20-09-316-013-0000 20-09-316-013-0000 20-09-113-037-0000 20-113-037-0000 20-09-113-037-0000 20-09-113-037-0000 20-09-113-037-0000 20-09-113-037-0000 20-09-113-037-0000 20-09-113-037-0000 20-09-113-037-0000 20-113-037-0000 20-15-113-037-0000 20-15-113-037-0000 20-15-113-037-0000 20-15-113-037-0000 20-15-113-037-0000 20-15-113-037-0000 20-15-113-037-0000 20-15-113-037-0000 20-15-113-037-0000 20-15-113-037-0000 20-16-219-025-0000 20-16-219-025-0000 20-16-219-025-0000 20-16-219-035-0000 20-16-219-035-0000 20-16-219-035-0000 20-08-437-035-0000 20-08-437-035-0000 20-08-314-033-0000 20-08-314-033-0000 20-08-316-033-0000 20-08-417-003-0000 20-08-417-003-0000 20-08-417-003-0000 20-08-417-003-0000 20-08-413-036-0000 20-08-413-036-0000 20-08-413-036-0000 20-08-413-036-0000 20-16-113-036-0000 20-16-113-036-0000 20-16-113-036-0000 20-16-113-036-0000 20-16-100-037-0000 | 933 W 51ST ST 5343 S BISHOP ST 5644 S INDIANA AVE 6638 S MICHIGAN AVE 5333 S HALSTED ST 330 W 58TH ST 722 W 51ST ST 6556 S UNION AVE 5724 S MICHIGAN AVE 728 W 54TH PL 5003 S HALSTED ST 1232 W 50TH ST 742 W 51ST ST 836 W 53RD PL 633 E 63RD ST 5726 S WABASH AVE 5342 S HALSTED ST 5124 S LOOMIS BLVD 5709 S MICHIGAN AVE 5342 S HASTED ST 5124 S LOOMIS BLVD 5709 S MICHIGAN AVE 5435 S ABERDEEN ST 817 W 54TH PL 5911 S WABASH AVE 5829 S LA SALLE ST 901 W 54TH ST 5740 S LA SALLE ST 901 W 54TH ST 815 W 53RD PL 5520 S EMERALD AVE 5316 S BISHOP ST 5130 S S ABERDEEN ST 815 W 53RD PL 5520 S EMERALD AVE 5316 S BISHOP ST 5330 S LAFAVETTE AVE | Owned by City | | RT-4 RS-3 RS-3 RS-3 RS-3 RS-3 RS-3 RS-3 RS-3 | 20 NEW CITY 20 NEW CITY 20 WASHINGTON PARK 20 GREATER GRAND CROSSING 20 NEW CITY 20 ENGLEWOOD 20 NEW CITY 20 ENGLEWOOD 20 NEW CITY 20 WOODLAWN 20 WASHINGTON PARK 20 NEW CITY 20 NEW CITY 20 NEW CITY 20 WASHINGTON PARK 20 ENGLEWOOD 20 WOODLAWN 20 NEW CITY 20 WASHINGTON PARK 20 ENGLEWOOD 20 NEW CITY 20 NEW CITY 20 ENGLEWOOD 20 NEW CITY 20 | Unverified Unverified Unverified Unverified Unverified Vnverified Partially Verified Partially Verified Partially Verified Partially Verified Unverified Partially Verified Partially Verified Partially Verified Unverified Partially Verified | | |
| 20-08-404-011-0000 20-08-315-022-0000 20-15-109-051-0000 20-12-105-046-0000 20-09-316-013-0000 20-113-033-0000 20-113-033-0000 20-114-003-0000 20-09-113-032-0000 20-09-113-002-0000 20-09-113-022-0000 20-09-113-022-0000 20-09-113-022-0000 20-08-12-003-0000 20-15-113-022-0000 20-15-113-022-0000 20-15-113-022-0000 20-15-113-022-0000 20-15-113-022-0000 20-15-113-022-0000 20-16-219-023-0000 20-16-219-023-0000 20-08-402-020-0000 20-08-402-020-0000 20-08-402-020-0000 20-08-402-020-0000 20-08-413-031-0000 20-08-413-031-0000 20-08-413-031-0000 20-08-413-031-0000 20-08-413-031-0000 20-08-413-031-0000 20-08-413-031-0000 20-08-413-031-0000 20-08-413-031-0000 20-08-413-031-0000 20-08-413-031-0000 20-08-413-031-0000 20-08-413-031-0000 20-08-413-031-0000 20-08-413-031-0000 20-08-413-031-0000 20-08-413-031-0000 20-08-413-031-0000 20-08-413-031-0000 20-08-413-031-0000 20-08-413-031-0000 20-08-413-031-0000 20-08-413-031-0000 20-08-413-031-0000 20-08-413-031-0000 20-08-413-031-0000 20-08-413-031-0000 20-08-413-031-0000 20-08-413-031-0000 20-08-413-031-0000 20-08-413-031-0000 20-08-413-031-0000 20-08-413-031-0000 20-08-413-031-0000 20-08-413-031-0000 20-08-413-031-0000 20-08-413-031-0000 20-08-413-031-0000 | 933 W 51ST ST 5343 S BISHOP ST 5644 S INDIANA AVE 6638 S MICHIGAN AVE 6638 S MICHIGAN AVE 5333 S HALSTED ST 722 W 51ST ST 722 W 51ST ST 722 W 51ST ST 722 W 51ST ST 723 W 51ST ST 724 S W 54TH PL 5003 S HALSTED ST 1232 W 50TH ST 742 W 51ST ST 836 W 53RD PL 633 E 63RD ST 742 W 51ST ST 836 W 53RD PL 633 E 63RD ST 5726 S WABASH AVE 5342 S HALSTED ST 5124 S LOOMIS BLVD 5709 S MICHIGAN AVE 5343 S HALSTED ST 5141 S EVANS AVE 5133 S ABERDEEN ST 817 W 54TH PL 5191 S WABASH AVE 5829 S LA SALLE ST 5424 S HALSTED ST 5424 S HALSTED ST 5426 S RISHOP ST 5005 S ABERDEEN ST 815 W 53RD PL 5320 S EMERALD AVE 5316 S BISHOP ST 5005 S ABERDEEN ST 5145 S LAFLIN ST 5330 S EMERALD AVE 5316 S BISHOP ST 5305 S ABERDEEN ST 845 W 51ST ST 5922 S LAFAIN ST 5330 S LAFLIN ST 5330 S LAFLIN ST 5744 S UNION AVE 5514 S EMERALD AVE 5314 S EMERALD AVE 5315 ST PL | Owned by City | | RT-4 RS-3 RS-3 RS-3 RS-3 RS-3 RS-3 RS-3 RS-3 | 20 NEW CITY 20 NEW CITY 20 WASHINGTON PARK 20 GREATER GRAND CROSSING 20 NEW CITY 20 ENGLEWOOD 20 NEW CITY 20 ENGLEWOOD 20 WASHINGTON PARK 20 NEW CITY 20 WOODLAWN 20 WASHINGTON PARK 20 NEW CITY 20 WOODLAWN 20 WASHINGTON PARK 20 ENGLEWOOD 20 WOODLAWN 20 NEW CITY | Unverified Unverified Unverified Unverified Vinverified Partially Verified Partially Verified Partially Verified Partially Verified Unverified Unverified Unverified Unverified Unverified Partially Verified Partially Verified Unverified Unverified Unverified Unverified Unverified Unverified Partially Verified Partially Verified Unverified Partially Verified Unverified Partially Verified Unverified Unverified Unverified Unverified Unverified Partially Verified Unverified Unverified Unverified Unverified | | |
| 20-08-404-011-0000 20-08-315-022-0000 20-10-10-09-051-0000 20-22-105-046-0000 20-09-316-013-0000 20-09-316-013-0000 20-09-113-037-0000 20-09-113-037-0000 20-09-113-037-0000 20-09-324-029-0000 20-09-324-029-0000 20-09-113-029-0000 20-09-113-029-0000 20-09-113-029-0000 20-09-113-029-0000 20-15-113-029-0000 20-15-113-027-0000 20-15-113-027-0000 20-15-113-027-0000 20-15-113-027-0000 20-08-420-09000 20-08-409-0000 20-08-409-0000 20-16-218-039-0000 20-16-218-039-0000 20-16-218-039-0000 20-16-218-039-0000 20-16-218-039-0000 20-16-219-025-0000 20-08-428-048-0000 20-16-219-025-0000 20-08-428-048-0000 20-08-302-0000 20-08-302-0000 20-08-302-0000 20-08-302-0000 20-08-302-0000 20-08-313-0000 20-08-313-036-0000 20-08-313-036-0000 20-16-113-036-0000 20-16-113-036-0000 20-16-113-036-0000 20-08-420-027-0000 | 933 W 51ST ST 5343 S BISHOP ST 5644 S INDIANA AVE 6638 S MICHIGAN AVE 5333 S HALSTED ST 330 W 58TH ST 722 W 51ST ST 722 W 51ST ST 6556 S UNION AVE 5724 S MICHIGAN AVE 728 W 51ST ST 1232 W 50TH ST 742 W 54TH PL 5003 S HALSTED ST 1232 W 50TH ST 742 W 51ST ST 836 W 53RD PL 633 E 63RD ST 5726 S WABASH AVE 5342 S HALSTED ST 5124 S LOOMIS BLVD 5709 S MICHIGAN AVE 5749 S MICHIGAN AVE 5345 S HALSTED ST 6711 S EVANS AVE 5133 S ABERDEEN ST 817 W 54TH PL 5911 S WABASH AVE 5829 S LA SALLE ST 5424 S HALSTED ST 5740 S LA SALLE ST 901 W 54TH ST 815 W 53RD PL 5520 S EMERALD AVE 5305 S ABERDEEN ST 5145 S LAFLIN ST 5005 S ABERDEEN ST 5145 S LAFLIN ST 5030 S EMERALD AVE 5330 S EMERALD AVE 5330 S LAFLIN ST 5744 S UNION AVE 5514 S EMERALD AVE | Owned by City | | RT-4 RS-3 RS-3 RS-3 RS-3 RT-4 RM-5 RS-3 RS-3 RT-4 RM-5 RS-3 B3-2 RS-3 C1-2 RT-4 RM-5 RS-3 RS-3 RS-3 RS-3 RS-3 RS-3 RS-3 RS-3 | 20 NEW CITY 20 NEW CITY 20 WASHINGTON PARK 20 GREATER GRAND CROSSING 20 NEW CITY 20 ENGLEWOOD 20 NEW CITY 20 ENGLEWOOD 20 WASHINGTON PARK 20 NEW CITY | Unverified Unverified Unverified Unverified Unverified Unverified Partially Verified Partially Verified Partially Verified Unverified Unverified Unverified Unverified Unverified Unverified Partially Verified Partially Verified Partially Verified Unverified Unverified Unverified Unverified Unverified Partially Verified Partially Verified Partially Verified Unverified | | |
| 20-08-404-011-0000 20-08-315-022-0000 20-15-109-051-0000 20-12-105-046-0000 20-09-316-013-0000 20-09-316-013-0000 20-09-113-037-0000 20-113-037-0000 20-09-113-037-0000 20-09-113-037-0000 20-09-113-002-0000 20-09-113-029-0000 20-08-123-031-0000 20-15-113-027-0000 20-15-113-027-0000 20-15-113-027-0000 20-15-113-027-0000 20-15-113-027-0000 20-15-113-027-0000 20-15-113-027-0000 20-15-113-027-0000 20-15-113-027-0000 20-15-113-027-0000 20-15-113-027-0000 20-16-219-021-0000 20-16-219-021-0000 20-16-219-025-0000 20-16-219-025-0000 20-16-219-025-0000 20-16-219-025-0000 20-16-219-025-0000 20-16-219-025-0000 20-16-219-025-0000 20-16-219-025-0000 20-16-219-025-0000 20-16-219-025-0000 20-16-219-03-0000 20-08-427-023-0000 20-08-427-023-0000 20-08-417-003-0000 20-08-314-033-0000 20-08-314-033-0000 20-08-314-033-0000 20-08-315-036-0000 20-16-113-036-0000 20-16-113-036-0000 20-16-113-036-0000 20-16-113-036-0000 20-16-113-036-0000 20-08-421-0227-0000 20-08-421-0227-0000 20-08-421-0227-0000 20-08-421-0227-0000 20-08-421-0227-0000 20-08-421-0227-0000 20-08-421-0227-0000 20-08-421-0227-0000 | 933 W 51ST ST 5343 S BISHOP ST 5644 S INDIANA AVE 6638 S MICHIGAN AVE 6638 S MICHIGAN AVE 5333 S HALSTED ST 320 W 58TH ST 722 W 51ST ST 6556 S UNION AVE 728 W 54TH PL 5003 S HALSTED ST 1232 W 50TH ST 742 W 51ST ST 836 W 53RD PL 633 E 63RD ST 5726 S WABASH AVE 5342 S HALSTED ST 5124 S LOOMIS BLVD 5709 S MICHIGAN AVE 5749 S MICHIGAN AVE 5759 S MICHIGAN AVE 5769 S LA SALLE ST 5760 S LA SALLE ST 5760 S LA SALLE ST 5760 S A BERDEEN ST 5769 S MICHIGAN AVE 5316 S BISHOP ST 5306 S ABERDEEN ST 5145 S LAFLIN ST 5330 S LAFROVERN ST 5764 S UNION AVE 5514 S EMERALD AVE 5330 S LAFLIN ST 5764 S UNION AVE 5514 S EMERALD AVE 5330 S LAFLIN ST 5764 S UNION AVE 5514 S EMERALD AVE 5330 S LAFLIN ST 5764 S UNION AVE 5514 S EMERALD AVE 5330 S LAFLIN ST 5764 S UNION AVE 5514 S EMERALD AVE 5330 S LAFLIN ST 5764 S UNION AVE 5514 S EMERALD AVE 5330 S LAFLIN ST 5764 S UNION AVE 5514 S EMERALD AVE 5330 S LAFLIN ST 5764 S UNION AVE 5514 S EMERALD AVE 5330 S LAFLIN ST 5764 S UNION AVE 5514 S EMERALD AVE 5330 S LAFLIN ST 5764 S UNION AVE 5514 S EMERALD AVE 5330 S LAFLIN ST 5764 S UNION AVE 5515 S STEWART AVE | Owned by City | | RT-4 RS-3 RS-3 RS-3 RS-3 RS-3 RS-3 RS-3 RS-3 | 20 NEW CITY 20 NEW CITY 20 WASHINGTON PARK 20 GREATER GRAND CROSSING 20 NEW CITY 20 ENGLEWOOD 20 NEW CITY 20 ENGLEWOOD 20 NEW CITY 20 WOODLAWN 20 WASHINGTON PARK 20 NEW CITY 20 WASHINGTON PARK 20 ENGLEWOOD 20 WOODLAWN 20 NEW CITY 20 ROBER CITY 20 ENGLEWOOD 20 NEW CITY 20 ENGLEWOOD 20 NEW CITY | Unverified Unverified Unverified Unverified Unverified Vnverified Partially Verified Partially Verified Partially Verified Partially Verified Unverified Partially Verified Partially Verified Partially Verified Partially Verified Unverified | | |
| 20-08-404-011-0000 20-08-315-022-0000 20-10-15-109-051-0000 20-10-15-109-051-0000 20-09-316-013-0000 20-09-316-013-0000 20-09-316-013-0000 20-09-113-037-0000 20-15-114-005-0000 20-09-324-029-0000 20-08-123-031-0000 20-09-113-029-0000 20-08-123-031-0000 20-08-123-031-0000 20-08-20-205-0000 20-15-113-027-0000 20-15-113-027-0000 20-18-20-205-0000 20-18-303-031-0000 20-18-115-002-0000 20-18-20-205-0000 20-18-303-031-0000 20-18-20-205-0000 20-18-205-0000 20-18-205-0000 20-18-205-0000 20-18-205-0000 20-18-205-0000 20-18-205-0000 20-18-205-0000 20-18-205-0000 20-18-303-0000 20-18-303-0000 20-18-303-0000 20-18-303-0000 20-18-303-0000 20-18-303-0000 20-18-303-0000 20-18-303-0000 20-18-303-0000 20-08-313-036-0000 20-08-313-036-0000 20-16-100-037-0000 20-16-100-037-0000 20-16-100-037-0000 20-16-100-037-0000 20-16-100-037-0000 20-16-100-037-0000 20-16-100-037-0000 20-16-100-037-0000 20-16-100-037-0000 20-16-100-037-0000 20-16-100-037-0000 20-16-100-037-0000 20-16-100-037-0000 20-08-425-025-0000 20-08-425-025-0000 20-08-425-025-0000 20-08-425-025-0000 20-08-425-025-0000 20-08-425-025-0000 20-08-425-025-0000 20-08-425-025-0000 20-08-425-025-0000 | 933 W 51ST ST 5343 S BISHOP ST 5644 S INDIANA AVE 6638 S MICHIGAN AVE 6538 S MICHIGAN AVE 5333 S HALSTED ST 330 W 58TH ST 722 W 51ST ST 6556 S UNION AVE 55724 S MICHIGAN AVE 728 W 51T ST 1232 W 50TH ST 742 W 51T ST 1232 W 50TH ST 742 W 51T ST 1232 W 50TH ST 742 W 51ST ST 1232 W 50TH ST 1234 S LASALLE ST 134 S LASALLE ST 135 A SABRODEN ST 135 S ABERDEEN ST 135 S ABERDEEN ST 1345 S LAFLIN ST 1350 S EMERALD AVE 1330 S LAFLIN ST 15744 S UNION AVE 1514 S EMERALD AVE 1314 S LAFLIN ST 15744 S UNION AVE 1514 S EMERALD AVE 1142 W GARFIELD BILD 118 W 51ST PL 130 W 53RD PL 1529 S STEWART AVE 522 S LA SALLE ST | Owned by City | | RT-4 RS-3 RS-3 RS-3 RS-3 RS-3 RS-3 RS-3 RS-3 | 20 NEW CITY 20 NEW CITY 20 WASHINGTON PARK 20 GREATER GRAND CROSSING 20 NEW CITY 20 ENGLEWOOD 20 NEW CITY 20 ENGLEWOOD 20 WASHINGTON PARK 20 NEW CITY 20 WOODLAWN 20 WASHINGTON PARK 20 ENGLEWOOD 20 WASHINGTON PARK 20 EW CITY 20 NEW CIT | Unverified Unverified Unverified Unverified Unverified Unverified Partially Verified Partially Verified Partially Verified Partially Verified Unverified Unverified Unverified Unverified Partially Verified Partially Verified Partially Verified Partially Verified Partially Verified Partially Verified Unverified | | |
| 20-08-404-011-0000 20-08-315-022-0000 20-15-109-051-0000 20-12-105-046-0000 20-09-316-013-0000 20-09-316-013-0000 20-09-113-037-0000 20-113-037-0000 20-09-113-037-0000 20-09-113-037-0000 20-09-113-002-0000 20-09-113-029-0000 20-08-123-031-0000 20-15-113-027-0000 20-15-113-027-0000 20-15-113-027-0000 20-15-113-027-0000 20-15-113-027-0000 20-15-113-027-0000 20-15-113-027-0000 20-15-113-027-0000 20-15-113-027-0000 20-15-113-027-0000 20-15-113-027-0000 20-16-219-021-0000 20-16-219-021-0000 20-16-219-025-0000 20-16-219-025-0000 20-16-219-025-0000 20-16-219-025-0000 20-16-219-025-0000 20-16-219-025-0000 20-16-219-025-0000 20-16-219-025-0000 20-16-219-025-0000 20-16-219-025-0000 20-16-219-03-0000 20-08-427-023-0000 20-08-427-023-0000 20-08-417-003-0000 20-08-314-033-0000 20-08-314-033-0000 20-08-314-033-0000 20-08-315-036-0000 20-16-113-036-0000 20-16-113-036-0000 20-16-113-036-0000 20-16-113-036-0000 20-16-113-036-0000 20-08-421-0227-0000 20-08-421-0227-0000 20-08-421-0227-0000 20-08-421-0227-0000 20-08-421-0227-0000 20-08-421-0227-0000 20-08-421-0227-0000 20-08-421-0227-0000 | 933 W 51ST ST 5343 S BISHOP ST 5644 S INDIANA AVE 6638 S MICHIGAN AVE 6638 S MICHIGAN AVE 5333 S HALSTED ST 320 W 58TH ST 722 W 51ST ST 6556 S UNION AVE 728 W 54TH PL 5003 S HALSTED ST 1232 W 50TH ST 742 W 51ST ST 836 W 53RD PL 633 E 63RD ST 5726 S WABASH AVE 5342 S HALSTED ST 5124 S LOOMIS BLVD 5709 S MICHIGAN AVE 5749 S MICHIGAN AVE 5759 S MICHIGAN AVE 5769 S LA SALLE ST 5760 S LA SALLE ST 5760 S LA SALLE ST 5760 S A BERDEEN ST 5769 S MICHIGAN AVE 5316 S BISHOP ST 5306 S ABERDEEN ST 5145 S LAFLIN ST 5330 S LAFROVERN ST 5764 S UNION AVE 5514 S EMERALD AVE 5330 S LAFLIN ST 5764 S UNION AVE 5514 S EMERALD AVE 5330 S LAFLIN ST 5764 S UNION AVE 5514 S EMERALD AVE 5330 S LAFLIN ST 5764 S UNION AVE 5514 S EMERALD AVE 5330 S LAFLIN ST 5764 S UNION AVE 5514 S EMERALD AVE 5330 S LAFLIN ST 5764 S UNION AVE 5514 S EMERALD AVE 5330 S LAFLIN ST 5764 S UNION AVE 5514 S EMERALD AVE 5330 S LAFLIN ST 5764 S UNION AVE 5514 S EMERALD AVE 5330 S LAFLIN ST 5764 S UNION AVE 5514 S EMERALD AVE 5330 S LAFLIN ST 5764 S UNION AVE 5514 S EMERALD AVE 5330 S LAFLIN ST 5764 S UNION AVE 5515 S STEWART AVE | Owned by City | | RT-4 RS-3 RS-3 RS-3 RS-3 RS-3 RS-3 RS-3 RS-3 | 20 NEW CITY 20 NEW CITY 20 WASHINGTON PARK 20 GREATER GRAND CROSSING 20 NEW CITY 20 ENGLEWOOD 20 NEW CITY 20 ENGLEWOOD 20 NEW CITY 20 WOODLAWN 20 WASHINGTON PARK 20 NEW CITY 20 WASHINGTON PARK 20 ENGLEWOOD 20 WOODLAWN 20 NEW CITY 20 ROBER CITY 20 ENGLEWOOD 20 NEW CITY 20 ENGLEWOOD 20 NEW CITY | Unverified Unverified Unverified Unverified Unverified Vnverified Partially Verified Partially Verified Partially Verified Partially Verified Unverified Partially Verified Partially Verified Partially Verified Partially Verified Unverified | | |

| 20-16-221-011-0000 | | | | | | |
|-----------------------------------------------------------------------------------------------------------------------------------------------------------------------------------------------------------------------------------------------------------------------------------------------------------------------------------------------------------------------------------------------------------------------------------------------------------------------------------------------------------------------------------------------------------------------------------------------------------------------------------------------------------------------------------------------------------------------------------------------------------------------------------------------------------------------------------------------------------------------------------------------------------------------------------------------------------------------------------------------------------------------------------------------------------------------------------------|------------------------------------------------------------------------------------------------------------------------------------------------------------------------------------------------------------------------------------------------------------------------------------------------------------------------------------------------------------------------------------------------------------------------------------------------------------------------------------------------------------------------------------------------------------------------------------------------------------------------------------------------------------------------------------------------------------------------------------------------------------------------------------------|-----------------------------------------------------------------------------------------------------------------------------------------------------------------------------------------------------------------------------------------------------------------------------------------------------------------------------------------------------------------------------------------------------------------------------------------------------------------------------------------------------------------------------------------------------------------------------------------------------------------------------------------------------------------------------------------------------------------------------------------------------------------------------------------------------------------------------------------------------------------------------------------------------------------------------------------------------------------------------------------------------------------------------------------------------------------------------------------------------------------------------------------------------------------------------------------------------------|----------------------------------------------------------------------------------------------------------------------------------------------|--------------------------------------------------------------------------------------------------------------------------------------------------------------------------------------------------------------------------------------------------------------------------------------------------------------------------------------------------------------------------------------------------------------------------------------------------------------------------------------------------------------------------------------------------------------------------------------------------------------------------------------------------------------------------------------------------------------------------------------------------------------------------------------------------------------------------------------------------------------------------------------------------------------------------------------------------------------------------------------------------------------------------------------------------------------------------------------------------------------------------------------------------------------------------------------------------------------------------------------------------------------------------------------------------------------------------------------------------------------------------------------------------------------------------------------------------------------------------------------------------------------------------------------------------------------------------------------------------------------------------------------------------------------------------------------------------------------------------------------------------------------------------------------------------------------------------------------------------------------------------------------------------------------------------------------------------------------------------------------------------------------------------------------------------------------------------------------------------------------------------------|--------------------------------------------------------------------------------------------------------------------------------------------------------------------------------------------------------------------------------------------------------------------------------------------------------------------------------------------------------------------------------------------------------------------------------------------------------------------------------------------------------------------------------------------------------------------------------------------------------------------------------------------------------------------------------------------------------------------------------------------------------------------------------------------------------------------------------------------------------------------------------------------------------------------------------------------------------------------------------------------------------------------------------------------------------------------------------------------------------------------------------------------------------------------------------------------------------------------------------------------------------------------------------------------------------------------------------------------------------------------------------------------------------------------------------------------------------------------------------------------------------------------------------------------------------------------------------------------------------------------------------------------------------------------------------------------------------------------------------------------------------------------------------------------------------------------------------------------------------------------------------------------------------------------------------------------------------------------------------------------------------------------------------------------------------------------------------------------------------------------------------|-----------------------------------------------------|
| | 5757 S LAFAYETTE AVE | Owned by City - | RS-3 | 20 WASHINGTON PARK | Partially Verified - | - |
| 20-08-409-003-0000 | 5207 S MAY ST | Owned by City - | RS-3 | 20 NEW CITY | Unverified - | - |
| 20-08-415-046-0000 | 5350 S MAY ST | Owned by City - | RS-3 | 20 NEW CITY | Unverified - | - |
| 20-23-109-047-0000 | 6468 S UNIVERSITY AVE | Owned by City - | B1-2 | 20 WOODLAWN | Unverified - | - |
| 20-08-127-043-0000 | 1410 W 51ST ST | Owned by City - | B3-2 | 20 NEW CITY | Partially Verified - | - |
| 20-16-217-002-0000 | 5803 S PRINCETON AVE | Owned by City - | RS-3 | 20 ENGLEWOOD | Unverified - | - |
| 20-17-207-004-0000 | 5521 S GREEN ST | Owned by City - | RS-3 | 20 ENGLEWOOD | Partially Verified - | - |
| 20-08-313-034-0000 20-16-213-009-0000 | 5326 S LAFLIN ST 5723 S LA SALLE ST | Owned by City - Owned by City - | RS-3 RS-3 | 20 NEW CITY 20 ENGLEWOOD | Unverified - Partially Verified - | - |
| 20-08-216-044-0000 | 1040 W 51ST ST | Owned by City - | B3-2 | 20 NEW CITY | Unverified - | |
| 20-08-403-023-0000 | 5145 S CARPENTER ST | Owned by City - | RS-3 | 20 NEW CITY | Partially Verified - | |
| 20-16-405-001-0000 | 5901 S LA SALLE ST | Owned by City - | RS-3 | 20 ENGLEWOOD | Unverified - | - |
| 20-08-219-035-0000 | 816 W 50TH PL | Owned by City - | RS-3 | 20 NEW CITY | Unverified - | - |
| 20-16-220-044-0000 | 5824 S LAFAYETTE AVE | Owned by City - | RS-3 | 20 WASHINGTON PARK | Unverified - | - |
| 20-16-101-043-0000 | 5520 S UNION AVE | Owned by City - | RS-3 | 20 ENGLEWOOD | Unverified - | - |
| 20-16-219-044-0000 | 5760 S PERRY AVE | Owned by City - | M1-1 | 20 WASHINGTON PARK | Unverified - | - |
| 20-08-215-002-0000 | 5005 S MAY ST | Owned by City - | RS-3 | 20 NEW CITY | Unverified - | - |
| 20-15-408-008-0000 | 6141 S DR MARTIN LUTHER KING JR DR | Owned by City - | RM-5 | 20 WOODLAWN | Partially Verified - | - |
| 20-15-404-006-0000 | 6000 S ST LAWRENCE AVE | Owned by City - | RM-5 | 20 WOODLAWN | Partially Verified - | - |
| 20-09-316-011-0000 20-08-403-018-0000 | 5329 S HALSTED ST | Owned by City - | C1-2 | 20 NEW CITY | Unverified - Unverified - | - |
| 20-08-403-018-0000 | 5131 S CARPENTER ST 5344 S HALSTED ST | Owned by City - Owned by City - | RS-3 C1-2 | 20 NEW CITY 20 NEW CITY | Partially Verified - | |
| 20-16-402-006-0000 | 337 W 59TH PL | Owned by City - | RS-3 | 20 ENGLEWOOD | Partially Verified - | _ |
| 20-17-207-009-0000 | 5545 S GREEN ST | Owned by City - | RS-3 | 20 ENGLEWOOD | Unverified - | - |
| 20-16-219-051-0000 | 140 W 59TH ST | Owned by City - | RS-3 | 20 ENGLEWOOD | Partially Verified - | - |
| 20-17-214-011-0000 | 5637 S PEORIA ST | Owned by City - | RS-3 | 20 ENGLEWOOD | Partially Verified - | - |
| 20-08-407-010-0000 | 831 W 51ST PL | Owned by City - | RS-3 | 20 NEW CITY | Partially Verified - | - |
| 20-08-410-022-0000 | 5253 S ABERDEEN ST | Owned by City - | RS-3 | 20 NEW CITY | Partially Verified - | - |
| 20-08-402-012-0000 | 5129 S ABERDEEN ST | Owned by City - | RS-3 | 20 NEW CITY | Unverified - | - |
| 20-16-122-029-0000 | 5846 S LOWE AVE | Owned by City - | RS-3 | 20 ENGLEWOOD | Unverified - | - |
| 20-16-404-013-0000 | 5941 S WENTWORTH AVE | Owned by City - | C1-1 | 20 ENGLEWOOD | Unverified - | - |
| 20-22-402-043-0000 | 551 E 67TH ST | Owned by City - | B3-2 | 20 WOODLAWN | Partially Verified - | - |
| 20-16-406-036-0000 20-08-410-007-0000 | 5928 S STATE ST 5215 S ABERDEEN ST | Owned by City - Owned by City - | C1-2 RS-3 | 20 WASHINGTON PARK 20 NEW CITY | Unverified - Unverified - | - |
| 20-16-100-032-0000 | 5633 S HALSTED ST | Owned by City - | C1-2 | 20 ENGLEWOOD | Partially Verified - | |
| 20-09-308-031-0000 | 5230 S EMERALD AVE | Owned by City - | RS-3 | 20 NEW CITY | Partially Verified - | |
| 20-16-115-026-0000 | 5710 S WALLACE ST | Owned by City - | M1-2 | 20 ENGLEWOOD | Partially Verified - | - |
| 20-08-130-016-0000 | 5041 S THROOP ST | Owned by City - | RS-3 | 20 NEW CITY | Unverified - | - |
| 20-22-203-007-0000 | 549 E 63RD ST | Owned by City - | B3-3 | 20 WOODLAWN | Partially Verified - | - |
| 20-08-302-035-0000 | 5138 S BISHOP ST | Owned by City - | RS-3 | 20 NEW CITY | Unverified - | - |
| 20-16-219-010-0000 | 5761 S LA SALLE ST | Owned by City - | RS-3 | 20 ENGLEWOOD | Unverified - | - |
| 20-08-426-021-0000 | 5416 S MORGAN ST | Owned by City - | RS-3 | 20 NEW CITY | Unverified - | - |
| 20-16-220-021-0000 | 5819 S PERRY AVE | Owned by City - | RS-3 | 20 WASHINGTON PARK | Unverified - | - |
| 20-16-216-017-0000 | 317 W 58TH ST | Owned by City - | RS-3 | 20 ENGLEWOOD | Unverified - | - |
| 20-08-217-040-0000 | 1018 W 51ST ST | Owned by City - Owned by City - | B3-2 RS-3 | 20 NEW CITY 20 NEW CITY | Unverified - Partially Verified - | - |
| 20-08-428-018-0000 20-08-218-043-0000 | 815 W 54TH ST 900 W 50TH PL | Owned by City - | RS-3 | 20 NEW CITY | Partially Verified - | |
| 20-08-310-023-0000 | 5201 S LAFLIN ST | Owned by City - | RS-3 | 20 NEW CITY | Unverified - | _ |
| 20-09-308-007-0000 | 5217 S HALSTED ST | Owned by City - | C1-2 | 20 NEW CITY | Partially Verified - | - |
| 20-08-415-044-0000 | 5354 S MAY ST | Owned by City - | RS-3 | 20 NEW CITY | Unverified - | - |
| 20-16-401-009-0000 | 5925 S PRINCETON AVE | Owned by City - | RS-3 | 20 ENGLEWOOD | Partially Verified - | - |
| 20-08-416-015-0000 | 5339 S MAY ST | Owned by City - | RS-3 | 20 NEW CITY | Unverified - | - |
| 20-15-300-016-0000 | 5918 S WABASH AVE | Owned by City - | RT-4 | 20 WASHINGTON PARK | Partially Verified - | - |
| 20-22-407-065-0000 20-08-125-044-0000 | 6700 S DR MARTIN LUTHER KING JR DR 1508 W 51ST ST | Owned by City - Owned by City - | M1-2 B3-2 | 20 GREATER GRAND CROSSING 20 NEW CITY | Partially Verified - Unverified - | - |
| 20-15-101-007-0000 | 5551 S WABASH AVE | Owned by City - | RT-4 | 20 WASHINGTON PARK | Partially Verified - | |
| 20-23-218-005-0000 | 1414 E 65TH PL | Owned by City - | RM-5 | 20 WOODLAWN | Unverified - | _ |
| 20-16-408-020-0000 | 246 W 60TH ST | Owned by City - | RS-3 | 20 ENGLEWOOD | Partially Verified - | - |
| 20-08-216-004-0000 | 5007 S ABERDEEN ST | Owned by City - | RS-3 | 20 NEW CITY | Unverified - | - |
| 20-22-403-002-0000 | 640 E 67TH ST | Owned by City - | RT-4 | 20 WOODLAWN | Partially Verified - | - |
| 20-16-404-034-0000 | 5942 S LA SALLE ST | Owned by City - | RS-3 | 20 ENGLEWOOD | Unverified - | - |
| | | | | | | |
| 20-16-115-002-0000 | 5703 S LOWE AVE | Owned by City - | RS-3 | 20 ENGLEWOOD | Partially Verified - | - |
| 20-09-325-012-0000 | 614 W 54TH PL | Owned by City - | RS-3 | 20 NEW CITY | Partially Verified - | - |
| 20-09-325-012-0000 20-16-221-041-0000 | 614 W 54TH PL 5834 S STATE ST | Owned by City - Owned by City - | RS-3 C1-2 | 20 NEW CITY 20 WASHINGTON PARK | Partially Verified - Unverified - | - - - |
| 20-09-325-012-0000 20-16-221-041-0000 20-15-412-001-0000 | 614 W 54TH PL 5834 S STATE ST 601 E 61ST ST | Owned by City - Owned by City - Owned by City - | RS-3 C1-2 B2-1 | 20 NEW CITY 20 WASHINGTON PARK 20 WOODLAWN | Partially Verified - Unverified - Unverified - | - - - - |
| 20-09-325-012-0000 20-16-221-041-0000 | 614 W 54TH PL 5834 S STATE ST | Owned by City - Owned by City - | RS-3 C1-2 | 20 NEW CITY 20 WASHINGTON PARK | Partially Verified - Unverified - | - - - - - |
| 20-09-325-012-0000 20-16-221-041-0000 20-15-412-001-0000 20-15-117-019-0000 | 614 W 54TH PL 5834 S STATE ST 601 E 61ST ST 5720 S CALUMET AVE | Owned by City - Owned by City - Owned by City - Owned by City - | RS-3 C1-2 B2-1 RM-5 | 20 NEW CITY 20 WASHINGTON PARK 20 WOODLAWN 20 WASHINGTON PARK | Partially Verified - Unverified - Unverified - Unverified - | - - - - - |
| 20-09-325-012-0000 20-16-221-041-0000 20-15-412-001-0000 20-15-117-019-0000 20-16-102-057-0000 | 614 W 54TH PL 5834 5 STATE ST 601 E 61ST ST 5720 S CALUMET AVE 5530 S LOWE AVE | Owned by City - | RS-3 C1-2 B2-1 RM-5 RS-3 | 20 NEW CITY 20 WASHINGTON PARK 20 WOODLAWN 20 WASHINGTON PARK 20 ENGLEWOOD | Partially Verified - Unverified - Unverified - Unverified - Partially Verified - | - - - - - - - |
| 20-09-325-012-0000 20-16-221-041-0000 20-15-412-001-0000 20-15-117-019-0000 20-16-102-057-0000 20-08-401-036-0000 20-08-216-014-0000 20-08-216-014-0000 | 614 W S4TH PL 5834 S STATE ST 601 E 61ST ST 5720 S CALUMET AVE 5530 S LOWE AVE 5132 S ABERDEEN ST 5035 S ABERDEEN ST 854 W 52ND ST | Owned by City - | RS-3 C1-2 B2-1 RM-5 RS-3 RS-3 RS-3 | 20 NEW CITY 20 WASHINGTON PARK 20 WOODLAWN 20 WASHINGTON PARK 20 ENGLEWOOD 20 NEW CITY 20 NEW CITY 20 NEW CITY | Partially Verified - Unverified - Unverified - Unverified - Partially Verified - Unverified - Unverified - Unverified - | - - - - - - - - |
| 20-09-325-012-0000 20-16-221-041-0000 20-15-412-001-0000 20-15-117-019-0000 20-16-102-057-0000 20-08-216-014-0000 20-08-216-014-0000 20-08-407-018-0000 20-16-219-002-0000 | 614 W 54TH PL 5834 S 5TATE ST 601 E 615T ST 5720 S CALUMET AVE 5530 S LOWE AVE 5132 S ABERDEEN ST 5035 S ABERDEEN ST 5854 W 52ND ST 5741 S LA SALLE ST | Owned by City | RS-3 C1-2 B2-1 RM-5 RS-3 RS-3 RS-3 RS-3 | 20 NEW CITY 20 WASHINGTON PARK 20 WOODLAWN 20 WASHINGTON PARK 20 ENGLEWOOD 20 NEW CITY 20 NEW CITY 20 NEW CITY 20 NEW CITY 20 EWGLEWOOD | Partially Verified Unverified | - - - - - - - - - - - |
| 20-09-325-012-0000 20-16-221-041-0000 20-15-412-001-0000 20-15-117-019-0000 20-16-102-057-0000 20-08-401-036-0000 20-08-401-018-0000 20-08-407-018-0000 20-16-219-002-0000 20-08-309-027-0000 | 614 W S4TH PL 5834 S STATE ST 601 E 61ST ST 5720 S CALUMET AVE 5530 S LOWE AVE 5132 S ABERDEEN ST 5035 S ABERDEEN ST 584 W 52ND ST 5741 S LA SALLE ST 5116 S BISHOP ST | Owned by City - | RS-3 C1-2 B2-1 RM-5 RS-3 RS-3 RS-3 RS-3 RS-3 | 20 NEW CITY 20 WASHINGTON PARK 20 WOODLAWN 20 WASHINGTON PARK 20 ENGLEWOOD 20 NEW CITY 20 NEW CITY 20 NEW CITY 20 ENGLEWOOD 20 NEW CITY | Partially Verified | - - - - - - - - - - - |
| 20-09-325-012-0000 20-16-221-041-0000 20-15-117-019-0000 20-15-117-019-0000 20-16-102-057-0000 20-08-216-014-0000 20-08-216-014-0000 20-08-209-0000 20-16-219-002-0000 20-08-302-027-0000 20-08-303-017-0000 | 614 W S4TH PL 5834 S STATE ST 601 E 61ST ST 5720 S CALUMET AVE 530 S LOWE AVE 5132 S ABERDEEN ST 5035 S ABERDEEN ST 584 W 52ND ST 5741 S LA SALLE ST 5116 S BISHOP ST 5129 S CARPENTER ST | Owned by City | RS-3 C1-2 B2-1 RM-5 RS-3 RS-3 RS-3 RS-3 RS-3 RS-3 | 20 NEW CITY 20 WASHINGTON PARK 20 WOODLAWN 20 WASHINGTON PARK 20 ENGLEWOOD 20 NEW CITY 20 NEW CITY 20 NEW CITY 20 ENGLEWOOD 20 NEW CITY 20 ENGLEWOOD 20 NEW CITY 20 NEW CITY | Partially Verified Unverified Unverified Unverified Partially Verified Unverified | - - - - - - - - - - - |
| 20-09-325-012-0000 20-16-221-041-0000 20-15-117-019-0000 20-15-117-019-0000 20-16-102-057-0000 20-08-401-036-0000 20-08-216-014-0000 20-08-302-0020 20-08-302-027-0000 20-08-302-027-0000 20-08-403-017-0000 20-22-205-029-0000 | 614 W S4TH PL 5834 S STATE ST 601 E 61ST ST 5720 S CALUMET AVE 5530 S LOWE AVE 5132 S ABERDEEN ST 5035 S ABERDEEN ST 584 W 52ND ST 5741 S LA SALLE ST 5116 S BISHOP ST | Owned by City | RS-3 C1-2 B2-1 RM-5 RS-3 RS-3 RS-3 RS-3 RS-3 RS-3 RS-3 | 20 NEW CITY 20 WASHINGTON PARK 20 WOODLAWN 20 WASHINGTON PARK 20 ENGLEWOOD 20 NEW CITY 20 NEW CITY 20 NEW CITY 20 ENGLEWOOD 20 NEW CITY | Partially Verified | |
| 20-09-325-012-0000 20-16-221-041-0000 20-15-412-001-0000 20-15-117-019-0000 20-16-102-057-0000 20-08-401-036-0000 20-08-401-018-0000 20-08-407-018-0000 20-08-407-018-0000 20-08-403-017-0000 20-08-403-017-0000 20-08-403-017-0000 20-08-409-018-0000 20-08-409-018-0000 | 614 W S4TH PL 5834 S STATE ST 601 E 61ST ST 5720 S CALUMET AVE 5530 S LOWE AVE 5132 S ABERDEEN ST 5035 S ABERDEEN ST 584 W 52ND ST 5741 S LA SALLE ST 5116 S BISHOP ST 5129 S CARPENTER ST 6330 S LANGLEY AVE 5204 S ABERDEEN ST | Owned by City | RS-3 C1-2 B2-1 RM-5 RS-3 RS-3 RS-3 RS-3 RS-3 RS-3 | 20 NEW CITY 20 WASHINGTON PARK 20 WOODLAWN 20 WASHINGTON PARK 20 ENGLEWOOD 20 NEW CITY 20 NEW CITY 20 NEW CITY 20 EWC LITY 20 EWC LITY 20 EWC LITY 20 NEW CITY 20 WOODLAWN 20 NEW CITY | Partially Verified Unverified Unverified Unverified Partially Verified Unverified | |
| 20-09-325-012-0000 20-16-221-041-0000 20-15-117-019-0000 20-15-117-019-0000 20-16-102-057-0000 20-08-401-036-0000 20-08-216-014-0000 20-08-302-0020 20-08-302-027-0000 20-08-302-027-0000 20-08-403-017-0000 20-22-205-029-0000 | 614 W S4TH PL 5834 S STATE ST 601 E 61ST ST 5720 S CALUMET AVE 5530 S LOWE AVE 5132 S ABERDEEN ST 5035 S ABERDEEN ST 5035 S ABERDEEN ST 5741 S LA SALLE ST 5116 S BISHOP ST 5129 S CARPENTER ST 6330 S LANGLEY AVE | Owned by City | RS-3 C1-2 B2-1 RM-5 RS-3 RS-3 RS-3 RS-3 RS-3 RS-3 RS-3 RS-3 | 20 NEW CITY 20 WASHINGTON PARK 20 WOODLAWN 20 WASHINGTON PARK 20 ENGLEWOOD 20 NEW CITY 20 NEW CITY 20 NEW CITY 20 EWGLEWOOD 20 NEW CITY 20 EWGLEWOOD 20 NEW CITY | Partially Verified Unverified Unverified Unverified Partially Verified Unverified | |
| 20-09-325-012-0000 20-16-221-041-0000 20-15-412-001-0000 20-15-117-019-0000 20-16-102-057-0000 20-08-401-036-0000 20-08-401-036-0000 20-08-407-018-0000 20-08-202-0000 20-08-202-0000 20-08-202-20000 20-08-202-205-0000 20-08-403-017-0000 20-22-205-029-0000 20-08-409-025-0000 20-08-409-025-0000 | 614 W S4TH PL 5834 S STATE ST 601 E 61ST ST 5720 S CALUMET AVE 530 S LOWE AVE 5132 S ABERDEEN ST 5035 S ABERDEEN ST 5035 S ABERDEEN ST 5741 S LA SALLE ST 5116 S BISHOP ST 5129 S CARPENTER ST 6330 S LANGLEY AVE 5204 S ABERDEEN ST | Owned by City | RS-3 C1-2 B2-1 RM-5 RS-3 RS-3 RS-3 RS-3 RS-3 RS-3 RS-3 RS-3 | 20 NEW CITY 20 WASHINGTON PARK 20 WOODLAWN 20 WASHINGTON PARK 20 ENGLEWOOD 20 NEW CITY 20 NEW CITY 20 NEW CITY 20 ENGLEWOOD 20 NEW CITY | Partially Verified Unverified Unverified Dunverified Unverified | |
| 20-09-325-012-0000 20-16-221-041-0000 20-15-412-001-0000 20-15-117-019-0000 20-16-102-057-0000 20-08-401-036-0000 20-08-401-036-0000 20-08-407-018-0000 20-08-403-012-0000 20-08-202-0000 20-08-202-0000 20-08-403-017-0000 20-22-05-029-0000 20-08-409-025-0000 20-08-409-017-0000 20-16-221-0010-0000 20-16-221-0010-0000 20-16-221-005-0000 20-09-308-028-0000 | 614 W S4TH PL 5834 S STATE ST 601 E 61ST ST 5720 S CALUMET AVE 5530 S LOWE AVE 5132 S ABERDEEN ST 5035 S ABERDEEN ST 5035 S ABERDEEN ST 5741 S LA SALLE ST 5116 S BISHOP ST 5129 S CARPENTER ST 6330 S LANGLEY AVE 5204 S ABERDEEN ST 834 W S1ST PL 5759 S PERRY AVE 5747 S LARAYETTE AVE 5222 S EMERALD AVE | Owned by City | RS-3 C1-2 B2-1 RM-5 RS-3 RS-3 RS-3 RS-3 RS-3 RS-3 RS-3 RS-3 | 20 NEW CITY 20 WASHINGTON PARK 20 WOODLAWN 20 WASHINGTON PARK 20 ENGLEWOOD 20 NEW CITY 20 WOODLAWN 20 NEW CITY 20 WASHINGTON PARK 20 NEW CITY | Partially Verified Unverified Partially Verified Partially Verified Unverified Unverifie | |
| 20-09-325-012-0000 20-16-221-041-0000 20-15-117-010-0000 20-15-117-019-0000 20-16-102-057-0000 20-08-401-036-0000 20-08-216-014-0000 20-08-216-014-0000 20-08-302-027-0000 20-08-302-027-0000 20-08-403-017-0000 20-08-409-025-0000 20-08-409-025-0000 20-16-221-005-0000 20-16-221-005-0000 20-08-428-041-0000 20-08-428-041-0000 | 614 W S4TH PL 5834 S STATE ST 601 E 61ST ST 5720 S CALUMET AVE 5530 S LOWE AVE 5132 S ABERDEEN ST 5035 S ABERDEEN ST 5045 S ABERDEEN ST 5741 S LA SALLE ST 5116 S BISHOP ST 5129 S CARPENTER ST 6330 S LANGLEY AVE 5204 S ABERDEEN ST 834 W S1ST PL 5759 S PERRY AVE 5747 S LAFAVETTE AVE 5222 S EMBRALD AVE 5406 S HALSTED ST | Owned by City | RS-3 C1-2 B2-1 RM-5 RS-3 RS-3 RS-3 RS-3 RS-3 RT-4 RS-3 RS-3 RS-3 RS-3 RS-3 RS-3 RS-3 RS-3 | 20 NEW CITY 20 WASHINGTON PARK 20 WOODLAWN 20 WASHINGTON PARK 20 ENGLEWOOD 20 NEW CITY 20 WOODLAWN 20 NEW CITY 20 NEW CITY 20 WASHINGTON PARK 20 WASHINGTON PARK 20 NEW CITY 20 NEW CITY 20 NEW CITY | Partially Verified Unverified Unverified Partially Verified Unverified Partially Verified Partially Verified Unverified U | |
| 20-09-325-012-0000 20-16-221-041-0000 20-15-117-019-0000 20-15-117-019-0000 20-16-102-057-0000 20-08-401-036-0000 20-08-401-036-0000 20-08-407-018-0000 20-08-407-018-0000 20-08-403-017-0000 20-08-403-017-0000 20-08-403-017-0000 20-08-403-027-0000 20-08-403-027-0000 20-08-403-027-0000 20-08-403-027-0000 20-08-403-027-0000 20-16-221-005-0000 20-08-428-041-0000 20-08-428-041-0000 20-08-428-041-0000 | 614 W S4TH PL 5834 S 5TATE ST 601 E 61ST ST 5720 S CALUMET AVE 5530 S LOWE AVE 5132 S ABERDEEN ST 5035 S ABERDEEN ST 5041 S LOW ST 5741 S LA SALLE ST 5116 S BISHOP ST 5129 S CARPENTER ST 6330 S LANGLEY AVE 5204 S ABERDEEN ST 834 W S1ST PL 5759 S PERRY AVE 5747 S LAFAYETTE AVE 5222 S EMERALD AVE 5406 S HALSTED ST 1536 W 51ST ST | Owned by City | RS-3 C1-2 B2-1 RM-5 RS-3 RS-3 RS-3 RS-3 RS-3 RS-3 RS-3 RS-3 | 20 NEW CITY 20 WASHINGTON PARK 20 WOODLAWN 20 WASHINGTON PARK 20 ENGLEWOOD 20 NEW CITY 20 WOODLAWN 20 NEW CITY 20 NEW CITY 20 WASHINGTON PARK 20 WASHINGTON PARK 20 NEW CITY | Partially Verified - Unverified - | |
| 20-09-325-012-0000 20-16-221-041-0000 20-15-117-019-0000 20-15-117-019-0000 20-16-102-057-0000 20-08-401-036-0000 20-08-216-014-0000 20-08-216-014-0000 20-08-302-007-0000 20-08-302-027-0000 20-08-403-017-0000 20-08-403-017-0000 20-08-403-027-0000 20-16-220-011-0000 20-16-220-011-0000 20-16-221-005-0000 20-08-428-041-0000 20-08-428-041-0000 20-08-428-041-0000 20-08-428-041-0000 20-08-124-046-0000 20-08-000-030-0000 | 614 W S4TH PL 5834 S STATE ST 601 E 61ST ST 5720 S CALUMET AVE 5530 S LOWE AVE 5132 S ABERDEEN ST 5035 S ABERDEEN ST 5035 S ABERDEEN ST 5741 S LA SALLE ST 5116 S BISHOP ST 5129 S CARPENTER ST 6330 S LANGLEY AVE 5204 S ABERDEEN ST 834 W 51ST PL 5759 S PERRY AVE 5747 S LAFAYETTE AVE 5262 S EMERALD AVE 5406 S HALSTED ST 5136 W 51ST ST 5152 S MAY ST | Owned by City | RS-3 C1-2 B2-1 RM-5 RS-3 RS-3 RS-3 RS-3 RS-3 RS-3 RS-3 RS-3 | 20 NEW CITY 20 WASHINGTON PARK 20 WOODLAWN 20 WASHINGTON PARK 20 ENGLEWOOD 20 NEW CITY 20 WOODLAWN 20 NEW CITY | Partially Verified Unverified Unverified Partially Verified Unverified | |
| 20-09-325-012-0000 20-16-221-041-0000 20-15-117-010-0000 20-15-117-019-0000 20-15-117-019-0000 20-08-401-036-0000 20-08-216-014-0000 20-08-216-014-0000 20-08-302-027-0000 20-08-302-027-0000 20-08-403-017-0000 20-08-409-025-0000 20-08-409-025-0000 20-16-221-005-0000 20-16-221-005-0000 20-08-28-041-0000 20-08-124-046-0000 20-08-124-046-0000 20-08-124-046-0000 20-08-109-0000 | 614 W S4TH PL 5834 S STATE ST 601 E 61ST ST 5720 S CALUMET AVE 5530 S LOWE AVE 5132 S ABERDEEN ST 5035 S ABERDEEN ST 5741 S LA SALLE ST 5116 S BISHOP ST 5129 S CARPENTER ST 6330 S LANGLEY AVE 5204 S ABERDEEN ST 834 W S1ST PL 5759 S PERRY AVE 5747 S LAFAVETTE AVE 5222 S EMERALD AVE 5406 S HALSTED ST 1536 W 51ST ST 1536 W 51ST ST 1532 S MAY ST 4721 S ELIZABETH ST | Owned by City | RS-3 C1-2 B2-1 RM-5 RS-3 RS-3 RS-3 RS-3 RS-3 RT-4 RS-3 RS-3 RS-3 RS-3 RS-3 RS-3 RS-3 RS-3 | 20 NEW CITY 20 WASHINGTON PARK 20 WOODLAWN 20 WASHINGTON PARK 20 ENGLEWOOD 20 NEW CITY 20 WOODLAWN 20 NEW CITY 20 NEW CITY 20 WASHINGTON PARK 20 WASHINGTON PARK 20 WASHINGTON PARK 20 NEW CITY | Partially Verified Unverified Partially Verified Partially V | |
| 20-09-325-012-0000 20-16-221-041-0000 20-15-117-019-0000 20-15-117-019-0000 20-16-102-057-0000 20-08-401-036-0000 20-08-401-018-0000 20-08-407-018-0000 20-08-407-018-0000 20-08-403-017-0000 20-08-403-017-0000 20-08-403-017-0000 20-08-405-027-0000 20-08-405-027-0000 20-08-405-027-0000 20-08-408-027-0000 20-08-408-028-0000 20-08-409-028-0000 20-08-409-017-0000 20-08-409-017-0000 20-08-409-017-0000 20-08-409-017-0000 20-08-124-046-0000 20-08-400-039-00000 20-08-112-008-00000 20-08-117-0008-00000 | 614 W S4TH PL 5834 S 5TATE ST 601 E 61ST ST 5720 S CALUMET AVE 5530 S LOWE AVE 5132 S ABENDEN ST 5035 S ABENDEN ST 5741 S LA SALLE ST 5116 S BISHOP ST 5129 S CARPENTER ST 6330 S LANGLEY AVE 5204 S ABENDEEN ST 834 W 51ST PL 5759 S PERRY AVE 5747 S LAFAYETTE AVE 5222 S EMERALD AVE 5406 S HALSTED ST 1536 W 51ST ST 1536 W 51ST ST 5152 S MAY ST 4721 S ELIZABETH ST 5015 S HALSTED ST | Owned by City | RS-3 C1-2 B2-1 RM-5 RS-3 RS-3 RS-3 RS-3 RS-3 RS-3 RS-3 RS-3 | 20 NEW CITY 20 WASHINGTON PARK 20 WOODLAWN 20 WASHINGTON PARK 20 ENGLEWOOD 20 NEW CITY 20 WOODLAWN 20 NEW CITY 20 NEW CITY 20 NEW CITY 20 WASHINGTON PARK 20 WASHINGTON PARK 20 NEW CITY | Partially Verified Unverified Unverified | |
| 20-09-325-012-0000 20-16-221-041-0000 20-15-117-010-0000 20-15-117-019-0000 20-15-117-019-0000 20-08-401-036-0000 20-08-216-014-0000 20-08-216-014-0000 20-08-302-027-0000 20-08-302-027-0000 20-08-403-017-0000 20-08-409-025-0000 20-08-409-025-0000 20-16-221-005-0000 20-16-221-005-0000 20-08-28-041-0000 20-08-124-046-0000 20-08-124-046-0000 20-08-124-046-0000 20-08-109-0000 | 614 W S4TH PL 5834 S STATE ST 601 E 61ST ST 5720 S CALUMET AVE 5530 S LOWE AVE 5132 S ABERDEEN ST 5035 S ABERDEEN ST 5741 S LA SALLE ST 5116 S BISHOP ST 5129 S CARPENTER ST 6330 S LANGLEY AVE 5204 S ABERDEEN ST 834 W S1ST PL 5759 S PERRY AVE 5747 S LAFAVETTE AVE 5222 S EMERALD AVE 5406 S HALSTED ST 1536 W 51ST ST 1536 W 51ST ST 1532 S MAY ST 4721 S ELIZABETH ST | Owned by City | RS-3 C1-2 B2-1 RM-5 RS-3 RS-3 RS-3 RS-3 RS-3 RT-4 RS-3 RS-3 RS-3 RS-3 RS-3 RS-3 RS-3 RS-3 | 20 NEW CITY 20 WASHINGTON PARK 20 WOODLAWN 20 WASHINGTON PARK 20 ENGLEWOOD 20 NEW CITY 20 WOODLAWN 20 NEW CITY 20 NEW CITY 20 WASHINGTON PARK 20 WASHINGTON PARK 20 WASHINGTON PARK 20 NEW CITY | Partially Verified Unverified Partially Verified Partially V | |
| 20-09-325-012-0000 20-16-221-041-0000 20-15-117-019-0000 20-15-117-019-0000 20-16-102-057-0000 20-08-401-036-0000 20-08-216-014-0000 20-08-216-014-0000 20-08-302-027-0000 20-08-302-027-0000 20-08-409-025-0000 20-08-409-025-0000 20-08-409-025-0000 20-16-220-011-0000 20-16-220-011-0000 20-16-220-01000 20-08-409-025-0000 20-08-409-025-0000 20-08-409-025-0000 20-08-409-025-0000 20-08-409-025-0000 20-08-409-025-0000 20-08-409-025-0000 20-08-409-035-0000 20-08-409-035-0000 20-08-107-017-0000 20-08-107-017-0000 20-09-309-046-0000 20-09-309-046-0000 | 614 W S4TH PL 5834 S STATE ST 601 E 61ST ST 5720 S CALUMET AVE 5530 S LOWE AVE 5132 S ABERDEEN ST 5035 S ABERDEEN ST 5035 S ABERDEEN ST 5741 S LA SALLE ST 5116 S RISHOP ST 5129 S CARPENTER ST 6330 S LANGLEY AVE 5204 S ABERDEEN ST 834 W S1ST ST 19 5759 S PERRY AVE 5747 S LAFAVETTE AVE 5222 S EMBRALD AVE 5406 S HALSTED ST 1536 W 51ST ST 15125 S MAY ST 4721 S ELIZABETH ST 5015 S HALSTED ST 5256 S UNION AVE | Owned by City | RS-3 C1-2 B2-1 RM-5 RS-3 RS-3 RS-3 RS-3 RS-3 RS-3 RS-3 RS-3 | 20 NEW CITY 20 WASHINGTON PARK 20 WOODLAWN 20 WASHINGTON PARK 20 ENGLEWOOD 20 NEW CITY 20 NEW CITY 20 NEW CITY 20 NEW CITY 20 ENGLEWOOD 20 NEW CITY 20 WOODLAWN 20 NEW CITY 20 WOODLAWN 20 NEW CITY 20 WASHINGTON PARK 20 WASHINGTON PARK 20 WASHINGTON PARK 20 NEW CITY | Partially Verified Unverified Unverified Partially Verified Unverified Partially Verified Unverified Partially Verified Partially Verified | |
| 20-09-325-012-0000 20-16-221-041-0000 20-15-117-019-0000 20-15-117-019-0000 20-16-102-057-0000 20-08-401-036-0000 20-08-216-014-0000 20-08-216-014-0000 20-08-302-027-0000 20-08-302-027-0000 20-08-409-025-0000 20-08-409-025-0000 20-16-220-010-0000 20-16-221-005-0000 20-16-221-005-0000 20-08-408-0000 20-08-408-0000 20-08-107-017-0000 20-08-107-017-0000 20-08-107-017-0000 20-09-308-0000 20-08-107-017-0000 20-09-308-0000 20-09-312-006-0000 20-09-312-006-0000 20-09-312-006-0000 20-09-312-006-0000 20-09-310-0000 20-09-310-0000 20-09-316-0000 20-15-316-003-0000 20-08-408-0001 | 614 W S4TH PL 5834 S STATE ST 601 E 61ST ST 5720 S CALUMET AVE 5530 S LOWE AVE 5132 S ABERDEEN ST 5035 S ABERDEEN ST 5035 S ABERDEEN ST 5041 S LA SALLE ST 5116 S RISHOP ST 5116 S RISHOP ST 5129 S CARPENTER ST 6330 S LANGLEY AVE 5204 S ABERDEEN ST 834 W S1ST ST 125 S PERRY AVE 5747 S LAFAYETTE AVE 5222 S EMBRALD AVE 5406 S HALSTED ST 1536 W 51ST ST 5152 S MAY ST 4721 S EUZABETH ST 5015 S HALSTED ST 5256 S UNION AVE 23 E 59TH ST 313 E 61ST ST 313 E 61ST ST 313 E 61ST ST | Owned by City | RS-3 C1-2 B2-1 RM-5 RS-3 RS-3 RS-3 RS-3 RS-3 RS-3 RS-3 RS-3 | 20 NEW CITY 20 WASHINGTON PARK 20 WOODLAWN 20 WASHINGTON PARK 20 ENGLEWOOD 20 NEW CITY 20 WOODLAWN 20 NEW CITY 20 WOODLAWN 20 NEW CITY 20 WASHINGTON PARK 20 WASHINGTON PARK 20 WASHINGTON PARK 20 NEW CITY 20 NEM | Partially Verified Unverified Unverified Partially Verified Unverified Partially Verified Unverified | |
| 20-09-325-012-0000 20-16-221-041-0000 20-15-117-010-0000 20-15-117-019-0000 20-16-102-057-0000 20-08-401-036-0000 20-08-216-014-0000 20-08-302-027-0000 20-08-302-027-0000 20-08-403-017-0000 20-08-409-025-0000 20-08-409-025-0000 20-08-409-025-0000 20-16-221-005-0000 20-16-221-005-0000 20-08-124-046-0000 20-08-124-046-0000 20-08-121-008-0000 20-09-112-008-0000 20-09-112-008-0000 20-09-113-008-0000 20-15-116-003-0000 20-15-316-003-0000 20-08-405-027-0000 | 614 W S4TH PL 5834 S 5TATE 5T 601 E 61ST ST 5720 S CALUMET AVE 5530 S LOWE AVE 5132 S ABENDEEN ST 5035 S ABENDEEN ST 5035 S ABENDEEN ST 5741 S LA SALLE ST 5116 S BISHOP ST 5129 S CARPENTER ST 6330 S LANGLEY AVE 5204 S ABENDEEN ST 834 W 51ST PL 5759 S PERRY AVE 5747 S LAFAYETTE AVE 5222 S EMERALD AVE 5406 S HALSTED ST 1536 W 51ST ST 5152 S MAY ST 4721 S ELIZABETH ST 5015 S HALSTED ST 5256 S UNION AVE 236 E 59TH ST 313 E 61ST ST 5133 S CARPENTER ST | Owned by City | RS-3 C1-2 B2-1 RM-5 RS-3 RS-3 RS-3 RS-3 RS-3 RS-3 RS-3 RS-3 | 20 NEW CITY 20 WASHINGTON PARK 20 WOODLAWN 20 WASHINGTON PARK 20 ENGLEWOOD 20 NEW CITY 20 WASHINGTON PARK 20 WASHINGTON PARK 20 WASHINGTON PARK 20 WASHINGTON PARK 20 NEW CITY | Partially Verified Unverified Unv | |
| 20-09-325-012-0000 20-16-221-041-0000 20-15-117-019-0000 20-15-117-019-0000 20-16-102-057-0000 20-08-401-036-0000 20-08-401-036-0000 20-08-407-018-0000 20-08-407-018-0000 20-08-403-017-0000 20-08-403-017-0000 20-08-403-017-0000 20-08-405-027-0000 20-08-405-027-0000 20-08-405-027-0000 20-08-405-007-0000 20-08-405-007-0000 20-08-121-008-0000 20-08-121-008-0000 20-08-121-008-0000 20-08-121-008-0000 20-08-121-008-0000 20-08-131-008-0000 20-08-131-008-0000 20-08-131-008-0000 20-08-131-008-0000 20-15-316-003-0000 20-08-405-011-00000 20-08-405-011-00000 20-08-405-011-00000 20-08-405-011-00000 20-08-405-011-00000 20-08-405-011-00000 20-08-405-011-00000 20-08-405-011-00000 20-08-405-011-00000 20-08-405-011-00000 20-08-405-011-00000 20-08-405-011-00000 20-08-405-011-00000 20-08-405-011-00000 20-08-405-011-00000 | 614 W S4TH PL 5834 S 5TATE ST 601 E 61ST ST 5720 S CALUMET AVE 5530 S LOWE AVE 5132 S ABENDEEN ST 5035 S ABENDEEN ST 5035 S ABENDEEN ST 5741 S LA SALLE ST 5116 S BISHOP ST 5129 S CARPENTER ST 6330 S LANGLEY AVE 5204 S ABENDEEN ST 834 W 51ST PL 5759 S PERRY AVE 5747 S LAFAYETTE AVE 5222 E EMERALD AVE 5406 S HALSTED ST 1536 W 51ST ST 5152 S MAY ST 15152 S MAY ST 5152 S MAY ST 5153 S LA SALE ST 5131 E 61ST ST 5333 W 51ST ST 5132 E 59TH ST 5133 E 61ST ST 5133 C ARPENTER ST 5133 S CARPENTER ST 5133 S CARPENTER ST 5133 S CARPENTER ST 5135 S CARPENTER ST 5743 S LA SALLE ST | Owned by City | RS-3 C1-2 B2-1 RM-5 RS-3 RS-3 RS-3 RS-3 RS-3 RS-3 RS-3 RS-3 | 20 NEW CITY 20 WASHINGTON PARK 20 WOODLAWN 20 WASHINGTON PARK 20 ENGLEWOOD 20 NEW CITY 20 WOODLAWN 20 NEW CITY 20 WASHINGTON PARK 20 WASHINGTON PARK 20 WASHINGTON PARK 20 WASHINGTON PARK 20 NEW CITY | Partially Verified Unverified | |
| 20-09-325-012-0000 20-16-221-041-0000 20-15-117-019-0000 20-15-117-019-0000 20-16-102-057-0000 20-08-401-036-0000 20-08-216-014-0000 20-08-216-014-0000 20-08-302-027-0000 20-08-302-027-0000 20-08-409-017-0000 20-08-409-025-0000 20-08-409-025-0000 20-16-221-005-0000 20-16-221-005-0000 20-08-409-030-0000 20-08-124-046-0000 20-08-107-017-0000 20-08-107-017-0000 20-08-107-017-0000 20-09-308-0000 20-08-107-017-0000 20-09-308-0000 20-08-107-017-0000 20-09-308-0000 20-08-408-0000 20-08-408-0000 20-08-408-0000 20-15-119-038-0000 20-08-408-0000 20-08-408-0000 20-08-408-0000 20-08-408-0000 20-08-408-0000 20-08-408-0000 20-08-408-0011-0000 20-08-408-0011-0000 20-08-408-0011-0000 20-08-408-0011-0000 20-16-219-003-0000 20-16-119-003-0000 20-16-119-003-0000 20-16-119-003-0000 | 614 W S4TH PL 5834 S STATE ST 601 E 61ST ST 5720 S CALUMET AVE 5530 S LOWE AVE 5132 S ABERDEEN ST 5035 S ABERDEEN ST 5035 S ABERDEEN ST 5741 S LA SALLE ST 5116 S RISHOP ST 5129 S CARPENTER ST 516 S RISHOP ST 5129 S CARPENTER ST 6330 S LANGLEY AVE 5204 S ABERDEEN ST 834 W 51ST PL 5759 S PERRY AVE 5747 S LAFAVETTE AVE 5222 S EMBRALD AVE 5406 S HALSTED ST 1536 W 51ST ST 5152 S MAY ST 4721 S ELIZABETH ST 5015 S HALSTED ST 5256 S UNION AVE 23 E 59TH ST 5133 C CARPENTER ST 5133 S CARPENTER ST 5743 S LA SALLE ST 5743 S LA SALLE ST 5741 S WABASH AVE | Owned by City | RS-3 C1-2 B2-1 RM-5 RS-3 RS-3 RS-3 RS-3 RS-3 RS-3 RS-3 RS-3 | 20 NEW CITY 20 WASHINGTON PARK 20 WOODLAWN 20 WASHINGTON PARK 20 ENGLEWOOD 20 NEW CITY 20 WOODLAWN 20 NEW CITY 20 WOODLAWN 20 NEW CITY 20 WASHINGTON PARK 20 WASHINGTON PARK 20 WASHINGTON PARK 20 NEW CITY 20 NEW | Partially Verified Unverified Unverified Partially Verified Unverified Partially Verified Unverified | |
| 20-09-325-012-0000 20-16-221-041-0000 20-15-117-019-0000 20-15-117-019-0000 20-16-102-057-0000 20-08-401-036-0000 20-08-216-014-0000 20-08-216-014-0000 20-08-302-027-0000 20-08-302-027-0000 20-08-409-025-0000 20-08-409-025-0000 20-08-409-025-0000 20-16-221-005-0000 20-16-221-005-0000 20-08-124-046-0000 20-08-124-046-0000 20-08-119-038-0000 20-08-119-038-0000 20-08-119-038-0000 20-08-119-038-0000 20-08-119-038-0000 20-15-119-038-0000 20-15-119-038-0000 20-16-219-00000 20-08-403-027-0000 20-16-219-003-00000 20-08-403-027-0000 20-16-219-003-00000 20-16-219-003-00000 20-16-219-003-00000 20-16-219-003-00000 20-16-219-003-00000 20-16-219-003-00000 20-16-219-003-00000 20-16-219-003-00000 20-16-219-003-00000 20-16-219-003-00000 20-16-311-00000000 20-16-311-000000000 | 614 W S4TH PL 5834 S 5TATE ST 601 E 61ST ST 5720 S CALUMET AVE 5530 S LOWE AVE 5132 S ABENDEN ST 5035 S ABENDEN ST 5741 S LA SALLE ST 5116 S BISHOP ST 5129 S CARPENTER ST 6330 S LANGLEY AVE 5204 S ABENDEN ST 834 W 51ST PL 5759 S PERRY AVE 5747 S LAFAYETTE AVE 5222 S EMERALD AVE 5406 S HALSTED ST 1536 W 51ST ST 5152 S MAY ST 4721 S ELIZABETH ST 5015 S HALSTED ST 5152 S MAY ST 4721 S ELIZABETH ST 5015 S HALSTED ST 5136 S CARPENTER ST 5733 S CARPENTER ST 5733 S LA SALLE ST 5733 S LA SHOPD ST | Owned by City | RS-3 C1-2 B2-1 RM-5 RS-3 RS-3 RS-3 RS-3 RS-3 RS-3 RS-3 RS-3 | 20 NEW CITY 20 WASHINGTON PARK 20 WOODLAWN 20 WASHINGTON PARK 20 ENGLEWOOD 20 NEW CITY 20 | Partially Verified Unverified Unverified Partially Verified Unverified Partially Verified Unverified | |
| 20-09-325-012-0000 20-16-221-041-0000 20-15-117-019-0000 20-15-117-019-0000 20-16-102-057-0000 20-08-401-036-0000 20-08-401-036-0000 20-08-407-018-0000 20-08-407-018-0000 20-08-403-017-0000 20-08-403-017-0000 20-08-403-017-0000 20-08-403-017-0000 20-08-403-017-0000 20-08-403-027-0000 20-08-403-027-0000 20-08-403-017-0000 20-08-124-046-0000 20-08-124-046-0000 20-08-124-046-0000 20-08-124-046-0000 20-08-103-0000 20-08-103-0000 20-08-103-0000 20-08-103-0000 20-15-316-003-0000 20-08-405-011-0000 20-08-405-011-0000 20-08-405-011-0000 20-08-405-011-0000 20-08-405-011-0000 20-08-405-011-0000 20-16-219-003-0000 20-15-114-006-0000 20-15-114-006-0000 20-15-114-006-0000 20-15-110-0010000 20-08-311-002-0000 | 614 W S4TH PL 5834 S 5TATE ST 601 E 61ST ST 5720 S CALUMET AVE 5530 S LOWE AVE 5132 S ABENDEEN ST 5035 S ABENDEEN ST 5035 S ABENDEEN ST 5741 S LA SALLE ST 5116 S BISHOP ST 5129 S CARPENTER ST 6330 S LANGLEY AVE 5204 S ABENDEEN ST 834 W S1ST PL 5759 S PERRY AVE 5747 S LAFAYETTE AVE 5222 E EMERALD AVE 5406 S HALSTED ST 1536 W 51ST ST 1536 W 51ST ST 5152 S MAY ST 4721 S ELIZABETH ST 5015 S HALSTED ST 5256 S UNION AVE 232 E 59TH ST 313 E 61ST ST 313 E 61ST ST 5133 S CARPENTER ST 5743 S LA SALLE ST 5743 S WABASH AVE 5203 S BISHOP ST 223 E 5STH PL | Owned by City | RS-3 C1-2 B2-1 RM-5 RS-3 RS-3 RS-3 RS-3 RS-3 RS-3 RS-3 RS-3 | 20 NEW CITY 20 WASHINGTON PARK 20 WOODLAWN 20 WASHINGTON PARK 20 ENGLEWOOD 20 NEW CITY 20 WASHINGTON PARK 20 WASHINGTON PARK 20 WASHINGTON PARK 20 WASHINGTON PARK 20 NEW CITY 20 REM CITY 20 REM CITY 20 NEW CITY | Partially Verified Unverified Unverified Partially Verified Unverified Partially Verified Unverified | |
| 20-09-325-012-0000 20-16-221-041-0000 20-15-117-019-0000 20-15-117-019-0000 20-16-102-057-0000 20-08-401-036-0000 20-08-216-014-0000 20-08-216-014-0000 20-08-302-027-0000 20-08-302-027-0000 20-08-403-017-0000 20-08-403-027-0000 20-16-221-005-0000 20-16-221-005-0000 20-16-221-005-0000 20-08-405-038-0405-03000 20-08-405-030-03000 20-08-107-017-0000 20-08-107-017-0000 20-08-107-017-0000 20-08-107-017-0000 20-08-408-0000 20-08-408-0000 20-08-408-0000 20-08-408-0000 20-08-408-0000 20-08-408-0000 20-15-119-038-0000 20-08-403-0000 20-08-403-0000 20-15-119-038-0000 20-08-403-0000 20-08-403-0000 20-08-403-0000 20-08-403-0000 20-08-311-00000 20-08-311-00000 20-08-311-00000 20-08-311-00000 20-08-311-000000 20-08-311-00000 20-08-311-000000 20-08-311-000000 20-08-311-000000 20-08-311-0000000 20-08-311-0000000 | 614 W S4TH PL 5834 S STATE ST 601 E 61ST ST 5720 S CALUMET AVE 5530 S LOWE AVE 5132 S ABERDEEN ST 5035 S ABERDEEN ST 5035 S ABERDEEN ST 5741 S LA SALLE ST 5116 S RISHOP ST 5129 S CARPENTER ST 516 S RISHOP ST 5129 S CARPENTER ST 6330 S LANGLEY AVE 5204 S ABERDEEN ST 834 W 51ST PL 5759 S PERRY AVE 5747 S LAFAVETTE AVE 5222 S EMBERALD AVE 5406 S HALSTED ST 1536 W 51ST ST 5152 S MAY ST 4721 S ELIZABETH ST 5015 S HALSTED ST 5256 S UNION AVE 23 E 59TH ST 5133 S CARPENTER ST 5743 S LA SALLE ST 5743 S LA SALLE ST 5743 S WABASH AVE 5203 S RISHOP ST 5223 E STH PL 853 W 51ST PL | Owned by City | RS-3 C1-2 B2-1 RM-5 RS-3 RS-3 RS-3 RS-3 RS-3 RS-3 RS-3 RS-3 | 20 NEW CITY 20 WASHINGTON PARK 20 WOODLAWN 20 WASHINGTON PARK 20 ENGLEWOOD 20 NEW CITY 20 WOODLAWN 20 NEW CITY 20 WASHINGTON PARK 20 WASHINGTON PARK 20 WASHINGTON PARK 20 WEW CITY 20 NEW CITY 20 WASHINGTON PARK 20 NEW CITY | Partially Verified Unverified Unverified Partially Verified Unverified Partially Verified Unverified | |
| 20-09-325-012-0000 20-16-221-041-0000 20-15-117-019-0000 20-15-117-019-0000 20-16-102-057-0000 20-08-401-036-0000 20-08-401-036-0000 20-08-407-018-0000 20-08-407-018-0000 20-08-403-017-0000 20-08-403-017-0000 20-08-403-017-0000 20-08-403-017-0000 20-08-403-017-0000 20-08-403-027-0000 20-08-403-027-0000 20-08-403-017-0000 20-08-124-046-0000 20-08-124-046-0000 20-08-124-046-0000 20-08-124-046-0000 20-08-103-0000 20-08-103-0000 20-08-103-0000 20-08-103-0000 20-15-316-003-0000 20-08-405-011-0000 20-08-405-011-0000 20-08-405-011-0000 20-08-405-011-0000 20-08-405-011-0000 20-08-405-011-0000 20-16-219-003-0000 20-15-114-006-0000 20-15-114-006-0000 20-15-114-006-0000 20-15-110-0010000 20-08-311-002-0000 | 614 W S4TH PL 5834 S 5TATE ST 601 E 61ST ST 5720 S CALUMET AVE 5530 S LOWE AVE 5132 S ABENDEEN ST 5035 S ABENDEEN ST 5035 S ABENDEEN ST 5741 S LA SALLE ST 5116 S BISHOP ST 5129 S CARPENTER ST 6330 S LANGLEY AVE 5204 S ABENDEEN ST 834 W S1ST PL 5759 S PERRY AVE 5747 S LAFAYETTE AVE 5222 E EMERALD AVE 5406 S HALSTED ST 1536 W 51ST ST 1536 W 51ST ST 5152 S MAY ST 4721 S ELIZABETH ST 5015 S HALSTED ST 5256 S UNION AVE 232 E 59TH ST 313 E 61ST ST 313 E 61ST ST 5133 S CARPENTER ST 5743 S LA SALLE ST 5743 S WABASH AVE 5203 S BISHOP ST 223 E 5STH PL | Owned by City | RS-3 C1-2 B2-1 RM-5 RS-3 RS-3 RS-3 RS-3 RS-3 RS-3 RS-3 RS-3 | 20 NEW CITY 20 WASHINGTON PARK 20 WOODLAWN 20 WASHINGTON PARK 20 ENGLEWOOD 20 NEW CITY 20 WASHINGTON PARK 20 WASHINGTON PARK 20 WASHINGTON PARK 20 WASHINGTON PARK 20 NEW CITY 20 REM CITY 20 REM CITY 20 NEW CITY | Partially Verified Unverified Unverified Partially Verified Unverified Partially Verified Unverified | |
| 20-09-325-012-0000 20-16-221-041-0000 20-15-117-019-0000 20-15-117-019-0000 20-15-117-019-0000 20-16-102-057-0000 20-08-401-036-0000 20-08-216-014-0000 20-08-302-027-0000 20-08-302-027-0000 20-08-409-025-0000 20-08-409-025-0000 20-08-409-025-0000 20-08-409-025-0000 20-08-409-025-0000 20-08-409-025-0000 20-08-124-046-0000 20-08-124-046-0000 20-08-124-046-0000 20-09-309-046-0000 20-09-309-046-0000 20-15-119-038-0000 20-08-405-027-0000 20-15-119-038-0000 20-08-1316-003-0000 20-15-116-003-0000 20-15-116-003-0000 20-15-116-003-0000 20-15-116-003-0000 20-15-116-003-0000 20-15-116-003-0000 20-15-116-003-0000 20-15-116-003-0000 20-15-116-003-0000 20-15-116-003-0000 20-15-116-003-0000 20-15-116-003-0000 20-15-105-010-0000 20-15-105-010-0000 20-16-219-003-0000 20-16-219-003-0000 20-16-219-003-0000 | 614 W S4TH PL 5834 S 5TATE 5T 601 E 61ST ST 5720 S CALUMET AVE 5530 S LOWE AVE 5132 S ABENDEN ST 5035 S ABENDEN ST 5741 S LA SALLE ST 5116 S BISHOP ST 5129 S CARPENTER ST 6330 S LANGLEY AVE 5204 S ABENDEN ST 834 W 51ST PL 5759 S PERRY AVE 5747 S LAFAYETTE AVE 5222 S EMERALD AVE 5406 S HALSTED ST 1536 W 51ST ST 1536 W 51ST ST 5152 S MAY ST 4721 S ELIZABETH ST 5015 S HALSTED ST 5256 S UNION AVE 232 E 59TH ST 313 E 61ST ST 5133 C CARPENTER ST 5743 S LA SALLE ST 5743 S LA SALLE ST 5743 S LA SALLE ST 5733 S LA SALLE ST 5733 S LA SALLE ST 5735 S LA SHOP ST 5228 E 5STH PL 5853 W 51ST PL 5757 S LA SALLE ST | Owned by City | RS-3 C1-2 B2-1 RM-5 RS-3 RS-3 RS-3 RS-3 RS-3 RS-3 RS-3 RS-3 | 20 NEW CITY 20 WASHINGTON PARK 20 WOODLAWN 20 WASHINGTON PARK 20 ENGLEWOOD 20 NEW CITY 20 WASHINGTON PARK 20 WASHINGTON PARK 20 WASHINGTON PARK 20 WASHINGTON PARK 20 NEW CITY 20 REW CITY 20 NEW CITY | Partially Verified Unverified Unverified Partially Verified Unverified Partially Verified Unverified | |
| 20-09-325-012-0000 20-16-221-041-0000 20-15-117-019-0000 20-15-117-019-0000 20-16-102-057-0000 20-08-401-036-0000 20-08-216-014-0000 20-08-216-014-0000 20-08-302-027-0000 20-08-302-027-0000 20-08-302-027-0000 20-08-409-025-0000 20-08-409-025-0000 20-16-220-011-0000 20-16-220-011-0000 20-16-220-011-0000 20-08-405-027-0000 20-08-405-027-0000 20-08-405-0000 20-08-405-0000 20-08-405-0000 20-08-405-0000 20-08-405-0000 20-08-405-0000 20-08-405-0000 20-08-405-0000 20-08-405-0000 20-08-405-0000 20-08-405-0000 20-08-405-0000 20-08-405-0000 20-08-405-0000 20-08-405-0000 20-08-405-0000 20-08-405-0000 20-08-405-0000 20-08-407-002-0000 20-08-407-002-0000 20-08-407-002-0000 20-08-407-002-0000 20-08-407-002-0000 20-08-407-002-0000 20-08-407-002-0000 20-08-407-002-0000 20-08-407-002-0000 20-08-407-002-0000 20-08-407-002-0000 | 614 W 54TH PL 5834 S 5TATE ST 601 E 61ST ST 5720 S CALUMET AVE 5530 S LOWE AVE 5132 S ABERDEEN ST 5035 S ABERDEEN ST 5035 S ABERDEEN ST 5741 S LA SALLE ST 5116 S BISHOP ST 5129 S CARPENTER ST 6330 S LANGLEY AVE 5204 S ABERDEEN ST 834 W 51ST PL 5759 S PERRY AVE 524 S ABERDEEN ST 834 W 51ST PL 5759 S PERRY AVE 5747 S LAFAVETTE AVE 5222 S EMERALD AVE 5406 S HALSTED ST 1536 W 51ST ST 15136 W 51ST ST 5153 S CARPENTER ST 5256 S UNION AVE 23 E 59TH ST 313 E 61ST ST 833 W 51ST ST 5133 S CARPENTER ST 5713 S WABASH AVE 5203 S BISHOP ST 5223 E STH PL 853 W 51ST T 19 853 W 51ST T 5133 S CARPENTER ST 5733 S WABASH AVE 5203 S BISHOP ST 5223 E STH PL 853 W 51ST PL 8557 S LA SALLE ST 57575 S LA SALLE ST | Owned by City | RS-3 C1-2 B2-1 RM-5 RS-3 RS-3 RS-3 RS-3 RS-3 RS-3 RS-3 RS-3 | 20 NEW CITY 20 WASHINGTON PARK 20 WOODLAWN 20 WASHINGTON PARK 20 ENGLEWOOD 20 NEW CITY 20 WASHINGTON PARK 20 WASHINGTON PARK 20 WASHINGTON PARK 20 NEW CITY 20 NEW | Partially Verified Unverified Unverified Partially Verified Unverified | |
| 20-09-325-012-0000 20-16-221-041-0000 20-15-117-019-0000 20-15-117-019-0000 20-16-102-057-0000 20-08-401-036-0000 20-08-216-014-0000 20-08-216-014-0000 20-08-302-027-0000 20-08-302-027-0000 20-08-302-027-0000 20-08-409-025-0000 20-08-409-025-0000 20-16-220-011-0000 20-16-220-011-0000 20-16-220-011-0000 20-08-405-027-0000 20-08-405-027-0000 20-08-405-0000 20-08-405-0000 20-08-107-017-0000 20-08-107-017-0000 20-08-405-0000 20-08-405-0000 20-08-405-0000 20-08-405-011-0000 20-08-405-011-0000 20-08-405-011-0000 20-08-405-011-0000 20-08-405-011-0000 20-08-405-011-0000 20-08-405-011-0000 20-08-405-011-0000 20-08-405-011-0000 20-08-405-011-0000 20-08-405-011-0000 20-08-405-011-0000 20-08-405-011-0000 20-08-405-011-0000 20-08-405-010-0000 20-16-219-008-0000 20-16-219-008-0000 20-16-219-008-0000 20-08-409-031-0000 20-08-409-031-0000 20-08-409-031-0000 20-08-409-031-0000 20-08-420-026-0000 20-08-409-031-0000 20-08-420-026-0000 20-08-309-016-0000 | 614 W S4TH PL 5834 S STATE ST 601 E 61ST ST 5720 S CALUMET AVE 5530 S LOWE AVE 5132 S ABERDEEN ST 5035 S ABERDEEN ST 5035 S ABERDEEN ST 554 W S2ND ST 5741 S LA SALLE ST 5116 S RISHOP ST 5129 S CARPENTER ST 6330 S LANGLEY AVE 5204 S ABERDEEN ST 834 W S1ST PL 5759 S PERRY AVE 5747 S LAFAVETTE AVE 5222 S EMBRALD AVE 5406 S HALSTED ST 1536 W 51ST ST 15136 W 51ST ST 5153 S WAST 4721 S ELIZABETH ST 5015 S HALSTED ST 1536 S UNION AVE 23 E 5971H ST 313 E 61ST ST 833 W 51ST ST 5133 S CARPENTER ST 5743 S LA SALLE ST 5713 S WABASH AVE 5203 S BISHOP ST 223 E STSTH PL 853 W 51ST PL 5757 S LA SALLE ST 5757 S LA SALLE ST 5220 S ABERDEEN ST 834 W S3RD PL 10 W 597H ST 5200 S EMBRAD AVE | Owned by City | RS-3 C1-2 B2-1 RM-5 RS-3 RS-3 RS-3 RS-3 RS-3 RS-3 RS-3 RS-3 | 20 NEW CITY 20 WASHINGTON PARK 20 WOODLAWN 20 WASHINGTON PARK 20 ENGLEWOOD 20 NEW CITY 20 WOODLAWN 20 NEW CITY 20 WOODLAWN 20 NEW CITY 20 WOODLAWN 20 NEW CITY 20 WASHINGTON PARK 20 WASHINGTON PARK 20 WASHINGTON PARK 20 NEW CITY 20 ENGLEWOOD 20 WASHINGTON PARK 20 NEW CITY | Partially Verified Unverified Unverified Partially Verified Unverified Partially Verified Unverified Partially Verified Partially Verified Partially Verified | |
| 20-09-325-012-0000 20-16-221-041-0000 20-15-117-010-0000 20-15-117-019-0000 20-15-117-019-0000 20-08-401-036-0000 20-08-216-014-0000 20-08-216-014-0000 20-08-302-027-0000 20-08-302-027-0000 20-08-403-017-0000 20-08-409-025-0000 20-08-409-025-0000 20-16-221-005-0000 20-16-221-005-0000 20-08-405-0000 20-08-405-0000 20-08-405-0000 20-08-405-0000 20-08-124-046-0000 20-08-124-046-0000 20-08-124-046-0000 20-08-124-046-0000 20-08-124-046-0000 20-08-124-046-0000 20-08-405-011-0000 20-08-405-011-0000 20-08-405-011-0000 20-08-405-011-0000 20-08-405-011-0000 20-08-405-011-0000 20-08-405-011-0000 20-08-405-011-0000 20-08-405-011-0000 20-08-405-011-0000 20-08-405-011-0000 20-08-405-011-0000 20-08-405-011-0000 20-08-405-011-0000 20-08-405-011-0000 20-08-405-011-0000 20-08-405-011-0000 20-08-405-011-0000 20-08-405-011-0000 20-08-405-011-0000 20-08-405-011-0000 20-08-405-011-0000 20-08-405-010-0000 20-16-211-008-0000 20-08-409-031-0000 20-08-409-031-0000 20-08-409-031-0000 20-16-211-027-0000 20-16-211-027-0000 20-16-211-027-0000 20-16-141-038-0000 | 614 W S4TH PL 5834 S STATE ST 601 E 61ST ST 5720 S CALUMET AVE 5530 S LOWE AVE 5132 S ABERDEEN ST 5035 S ABERDEEN ST 5035 S ABERDEEN ST 5145 S ABERDEEN ST 516 S BISHOP ST 5119 S CARPENTER ST 6330 S LANGLEY AVE 5204 S ABERDEEN ST 834 W S1ST PL 5759 S PERRY AVE 5747 S LAFAVETTE AVE 5222 S EMBRALD AVE 5406 S HALSTED ST 1536 W 51ST ST 5152 S MAY ST 4721 S ELIZABETH ST 5015 S HALSTED ST 5256 S UNION AVE 23 E 59TH ST 313 E 61ST ST 5133 S CARPENTER ST 5743 S LA SALLE ST 5753 S ABERDEEN ST 833 W 51ST PL 5757 S LA SALLE ST 5220 S ABERDEEN ST 834 W 535R PL 10 W 59TH ST 5220 S ABERDEEN ST 834 W 535R PL 10 W 59TH ST 5200 S EMERALD AVE 6066 S STATE ST | Owned by City | RS-3 C1-2 B2-1 RM-5 RS-3 RS-3 RS-3 RS-3 RS-3 RS-3 RS-3 RS-3 | 20 NEW CITY 20 WASHINGTON PARK 20 WOODLAWN 20 WASHINGTON PARK 20 ENGLEWOOD 20 NEW CITY 20 WOODLAWN 20 NEW CITY 20 WASHINGTON PARK 20 WASHINGTON PARK 20 WASHINGTON PARK 20 NEW CITY 20 WASHINGTON PARK 20 WESHINGTON PARK 20 NEW CITY 20 WASHINGTON PARK 20 NEW CITY 20 NEW CI | Partially Verified Unverified Partially Verified | |
| 20-09-325-012-0000 20-16-221-041-0000 20-15-117-019-0000 20-15-117-019-0000 20-16-102-057-0000 20-08-401-036-0000 20-08-216-014-0000 20-08-216-014-0000 20-08-302-027-0000 20-08-302-027-0000 20-08-302-027-0000 20-08-409-025-0000 20-08-409-025-0000 20-16-220-011-0000 20-16-220-011-0000 20-16-220-011-0000 20-08-405-027-0000 20-08-405-027-0000 20-08-405-0000 20-08-405-0000 20-08-107-017-0000 20-08-107-017-0000 20-08-405-0000 20-08-405-0000 20-08-405-0000 20-08-405-011-0000 20-08-405-011-0000 20-08-405-011-0000 20-08-405-011-0000 20-08-405-011-0000 20-08-405-011-0000 20-08-405-011-0000 20-08-405-011-0000 20-08-405-011-0000 20-08-405-011-0000 20-08-405-011-0000 20-08-405-011-0000 20-08-405-011-0000 20-08-405-011-0000 20-08-405-010-0000 20-16-219-008-0000 20-16-219-008-0000 20-16-219-008-0000 20-08-409-031-0000 20-08-409-031-0000 20-08-409-031-0000 20-08-409-031-0000 20-08-420-026-0000 20-08-409-031-0000 20-08-420-026-0000 20-08-309-016-0000 | 614 W S4TH PL 5834 S STATE ST 601 E 61ST ST 5720 S CALUMET AVE 5530 S LOWE AVE 5132 S ABERDEEN ST 5035 S ABERDEEN ST 5035 S ABERDEEN ST 554 W S2ND ST 5741 S LA SALLE ST 5116 S RISHOP ST 5129 S CARPENTER ST 6330 S LANGLEY AVE 5204 S ABERDEEN ST 834 W S1ST PL 5759 S PERRY AVE 5747 S LAFAVETTE AVE 5222 S EMBRALD AVE 5406 S HALSTED ST 1536 W 51ST ST 15136 W 51ST ST 5153 S WAST 4721 S ELIZABETH ST 5015 S HALSTED ST 1536 S UNION AVE 23 E 5971H ST 313 E 61ST ST 833 W 51ST ST 5133 S CARPENTER ST 5743 S LA SALLE ST 5713 S WABASH AVE 5203 S BISHOP ST 223 E STSTH PL 853 W 51ST PL 5757 S LA SALLE ST 5757 S LA SALLE ST 5220 S ABERDEEN ST 834 W S3RD PL 10 W 597H ST 5200 S EMBRAD AVE | Owned by City | RS-3 C1-2 B2-1 RM-5 RS-3 RS-3 RS-3 RS-3 RS-3 RS-3 RS-3 RS-3 | 20 NEW CITY 20 WASHINGTON PARK 20 WOODLAWN 20 WASHINGTON PARK 20 ENGLEWOOD 20 NEW CITY 20 WOODLAWN 20 NEW CITY 20 WOODLAWN 20 NEW CITY 20 WOODLAWN 20 NEW CITY 20 WASHINGTON PARK 20 WASHINGTON PARK 20 WASHINGTON PARK 20 NEW CITY 20 ENGLEWOOD 20 WASHINGTON PARK 20 NEW CITY | Partially Verified Unverified Unverified Partially Verified Unverified Partially Verified Unverified Partially Verified Partially Verified Partially Verified | |

| 20-08-307-018-0000 | 5137 S ELIZABETH ST | Owned by City - | RT-4 | 20 NEW CITY | Partially Verified | |
|--------------------|-----------------------|-----------------|--------------|-----------------------|--------------------|-------------|
| 20-08-311-001-0000 | 5201 S BISHOP ST | Owned by City - | RS-3 | 20 NEW CITY | Unverified | |
| 20-09-316-016-0000 | 5341 S HALSTED ST | Owned by City - | C1-2 | 20 NEW CITY | Unverified | - |
| 20-16-219-018-0000 | 5811 S LA SALLE ST | Owned by City - | RS-3 | 20 ENGLEWOOD | Unverified | - |
| 20-08-420-009-0000 | 833 W 53RD ST | Owned by City - | RS-3 | 20 NEW CITY | Unverified | |
| 20-17-207-015-0000 | 5526 S HALSTED ST | Owned by City - | B3-2 | 20 ENGLEWOOD | Partially Verified | - |
| 20-09-316-008-0000 | 5321 S HALSTED ST | Owned by City - | C1-2 | 20 NEW CITY | Unverified | - |
| 20-09-308-036-0000 | 5242 S EMERALD AVE | Owned by City - | RS-3 | 20 NEW CITY | Unverified | _ |
| 20-17-423-060-0000 | 805 W 63RD ST | Owned by City - | C1-2 | 20 ENGLEWOOD | Unverified | _ |
| 20-16-100-035-0000 | 5657 S HALSTED ST | Owned by City - | C1-2 | 20 ENGLEWOOD | Unverified | |
| 20-08-427-032-0000 | 922 W 54TH PL | Owned by City - | RS-3 | 20 NEW CITY | Unverified | |
| | | | RS-3 | | | - |
| 20-16-219-027-0000 | 5831 S LA SALLE ST | Owned by City | | 20 ENGLEWOOD | Unverified | - |
| 20-16-219-032-0000 | 5847 S LA SALLE ST | Owned by City - | RS-3 | 20 ENGLEWOOD | Unverified | - |
| 20-08-310-010-0000 | 5225 S LAFLIN ST | Owned by City - | RS-3 | 20 NEW CITY | Unverified | - |
| 20-08-404-041-0000 | 916 W 51ST PL | Owned by City - | RS-3 | 20 NEW CITY | Partially Verified | - |
| 20-08-404-021-0000 | 909 W 51ST ST | Owned by City - | RT-4 | 20 NEW CITY | Unverified | - |
| 20-15-310-026-0000 | 6036 S CALUMET AVE | Owned by City - | RM-5 | 20 WASHINGTON PARK | Unverified | - |
| 20-08-415-045-0000 | 5356 S MAY ST | Owned by City - | RS-3 | 20 NEW CITY | Unverified | - |
| 20-08-313-025-0000 | 5302 S LAFLIN ST | Owned by City - | RS-3 | 20 NEW CITY | Partially Verified | - |
| 20-08-303-029-0000 | 5120 S LOOMIS BLVD | Owned by City - | RT-4 | 20 NEW CITY | Unverified | - |
| 20-16-406-037-0000 | 5932 S STATE ST | Owned by City - | C1-2 | 20 WASHINGTON PARK | Unverified | _ |
| 20-08-314-014-0000 | 5335 S LAFLIN ST | Owned by City - | RS-3 | 20 NEW CITY | Unverified | _ |
| 20-09-329-008-0000 | 637 W 54TH PL | Owned by City - | RS-3 | 20 NEW CITY | Unverified | |
| 20-17-214-032-0000 | 5656 S GREEN ST | Owned by City - | RS-3 | 20 ENGLEWOOD | Partially Verified | |
| 20-08-313-043-0000 | 5348 S LAFLIN ST | | RS-3 | 20 NEW CITY | Unverified | |
| | | Owned by City - | | | | - |
| 20-16-121-006-0000 | 5811 S EMERALD AVE | Owned by City - | RS-3 | 20 ENGLEWOOD | Partially Verified | - |
| 20-15-123-014-0000 | 5816 S CALUMET AVE | Owned by City - | RM-5 | 20 WASHINGTON PARK | Partially Verified | - |
| 20-22-223-017-0000 | 6545 S EVANS AVE | Owned by City - | RT-4 | 20 WOODLAWN | Partially Verified | - |
| 20-09-300-042-0000 | 5152 S EMERALD AVE | Owned by City - | RS-3 | 20 NEW CITY | Partially Verified | - |
| 20-08-404-024-0000 | 901 W 51ST ST | Owned by City - | RT-4 | 20 NEW CITY | Unverified | - |
| 20-08-214-040-0000 | 5044 S MAY ST | Owned by City - | RS-3 | 20 NEW CITY | Unverified | - |
| 20-08-405-008-0000 | 841 W 51ST ST | Owned by City - | RS-3 | 20 NEW CITY | Unverified | |
| 20-08-404-018-0000 | 915 W 51ST ST | Owned by City - | RT-4 | 20 NEW CITY | Unverified | - |
| 20-15-303-036-0000 | 5952 S PRAIRIE AVE | Owned by City - | RM-5 | 20 WASHINGTON PARK | Unverified | _ |
| 20-15-117-006-0000 | 5727 S PRAIRIE AVE | Owned by City - | RM-5 | 20 WASHINGTON PARK | Partially Verified | |
| 20-08-127-008-0000 | 5019 S BISHOP ST | Owned by City - | RT-4 | 20 NEW CITY | Unverified | |
| | | | RT-4 | | | - |
| 20-15-306-019-0000 | 6000 S WABASH AVE | Owned by City - | | 20 WASHINGTON PARK | Unverified | - |
| 20-16-100-072-0000 | 5648 S EMERALD AVE | Owned by City - | RS-3 | 20 ENGLEWOOD | Partially Verified | - |
| 20-16-219-053-0000 | 5826 S PERRY AVE | Owned by City - | M1-1 | 20 WASHINGTON PARK | Partially Verified | - |
| 20-08-215-031-0000 | 5020 S ABERDEEN ST | Owned by City - | RS-3 | 20 NEW CITY | Partially Verified | - |
| 20-16-101-052-0000 | 5600 S UNION AVE | Owned by City - | RS-3 | 20 ENGLEWOOD | Unverified | - |
| 20-07-230-037-0000 | 5046 S ASHLAND AVE | Owned by City - | B3-2 | 20 NEW CITY | Unverified | - |
| 20-09-329-016-0000 | 619 W 54TH PL | Owned by City - | RS-3 | 20 NEW CITY | Unverified | |
| 20-08-217-017-0000 | 5043 S CARPENTER ST | Owned by City - | RS-3 | 20 NEW CITY | Unverified | - |
| 20-16-100-012-0000 | 5537 S HALSTED ST | Owned by City - | B3-2 | 20 ENGLEWOOD | Partially Verified | - |
| 20-08-406-034-0000 | 926 W 52ND ST | Owned by City - | RS-3 | 20 NEW CITY | Unverified | _ |
| 20-08-216-041-0000 | 1046 W 51ST ST | Owned by City - | B3-2 | 20 NEW CITY | Unverified | |
| 20-15-304-029-0000 | 5928 S CALUMET AVE | Owned by City - | RM-5 | 20 WASHINGTON PARK | Partially Verified | |
| 20-15-113-009-0000 | 5717 S STATE ST | Owned by City - | B1-2 | 20 WASHINGTON PARK | Unverified | |
| | | | | | | |
| 20-15-301-009-0000 | 5940 S STATE ST | Owned by City | C1-2 | 20 WASHINGTON PARK | Partially Verified | - |
| 20-08-407-023-0000 | 842 W 52ND ST | Owned by City - | RS-3 | 20 NEW CITY | Unverified | - |
| 20-08-214-036-0000 | 5032 S MAY ST | Owned by City - | RS-3 | 20 NEW CITY | Unverified | - |
| 20-08-416-016-0000 | 5341 S MAY ST | Owned by City - | RS-3 | 20 NEW CITY | Unverified | - |
| 20-15-312-039-0000 | 6246 S WABASH AVE | Owned by City - | C1-2 | 20 WASHINGTON PARK | Partially Verified | - |
| 20-16-100-014-0000 | 5541 S HALSTED ST | Owned by City - | B3-2 | 20 ENGLEWOOD | Partially Verified | - |
| 20-08-221-019-0000 | 858 W 51ST ST | Owned by City - | C1-2 | 20 NEW CITY | Partially Verified | |
| 20-08-422-012-0000 | 841 W 53RD PL | Owned by City - | RS-3 | 20 NEW CITY | Unverified | - |
| 20-08-408-029-0000 | 5212 S MAY ST | Owned by City - | RS-3 | 20 NEW CITY | Unverified | _ |
| 20-08-422-021-0000 | 819 W 53RD PL | Owned by City - | RS-3 | 20 NEW CITY | Unverified | _ |
| 20-08-418-024-0000 | 5300 S MORGAN ST | Owned by City - | RS-3 | 20 NEW CITY | Unverified | |
| 20-16-102-060-0000 | 5542 S LOWE AVE | Owned by City - | RS-3 | 20 ENGLEWOOD | Unverified | |
| 20-16-218-046-0000 | 5822 S LA SALLE ST | Owned by City - | RS-3 | 20 ENGLEWOOD | Partially Verified | |
| | | | RS-2 | | Verified | 2/2/2008 |
| 25-04-124-052-0000 | 9010 S UNION AVE | Owned by City - | | 21 AUBURN GRESHAM | | 2/2/2008 - |
| 25-05-220-016-0000 | 8957 S CARPENTER ST | Owned by City - | RS-2 | 21 WASHINGTON HEIGHTS | Verified | 8/12/2009 - |
| 25-09-206-032-0000 | 9522 S LAFAYETTE AVE | Owned by City - | RS-3 | 21 ROSELAND | Verified | 6/13/2002 - |
| 20-33-117-004-0000 | 719 W 81ST ST | Owned by City - | RS-3 | 21 AUBURN GRESHAM | Unverified | - |
| 20-33-117-018-0000 | 8121 S EMERALD AVE | Owned by City - | RS-3 | 21 AUBURN GRESHAM | Unverified | - |
| 20-32-330-026-0000 | 8634 S RACINE AVE | Owned by City - | B3-1 | 21 AUBURN GRESHAM | Unverified | - |
| 20-33-308-008-0000 | 8516 S GIVINS CT | Owned by City - | RS-3 | 21 AUBURN GRESHAM | Unverified | |
| 20-32-430-022-0000 | 849 W 86TH ST | Owned by City - | RS-3 | 21 AUBURN GRESHAM | Unverified | |
| 20-32-107-030-0000 | 7942 S RACINE AVE | Owned by City - | B3-1 | 21 AUBURN GRESHAM | Unverified | |
| 25-04-412-018-0000 | 9442 S LA SALLE ST | Owned by City - | RS-2 | 21 ROSELAND | Verified | 6/24/2008 - |
| 25-05-120-008-0000 | 8939 S LOOMIS ST | Owned by City - | RT-3.5 | 21 WASHINGTON HEIGHTS | Unverified | - |
| 25-05-409-013-0000 | 9242 S VINCENNES AVE | Owned by City - | C1-1 | 21 WASHINGTON HEIGHTS | Unverified | |
| 25-06-207-068-0000 | 8868 S WINCHESTER AVE | Owned by City - | RS-2 | 21 AUBURN GRESHAM | Unverified | _ |
| 25-04-412-003-0000 | 9409 S WENTWORTH AVE | Owned by City - | RS-3 | 21 ROSELAND | Unverified | - |
| 25-04-412-003-0000 | 8818 S LOOMIS ST | Owned by City - | RS-3 | 21 AUBURN GRESHAM | Unverified | - |
| 25-05-111-025-0000 | 446 W 95TH PL | | RS-3 RS-2 | 21 WASHINGTON HEIGHTS | Unverified | _ |
| | | Owned by City - | | | | - |
| 25-05-112-033-0000 | 1335 W 89TH ST | Owned by City Y | RS-3 | 21 WASHINGTON HEIGHTS | Partially Verified | - |
| 25-04-206-051-0000 | 8836 S YALE AVE | Owned by City - | RS-2 | 21 ROSELAND | Partially Verified | 11/9/1966 - |
| 20-32-412-042-0000 | 8456 S SANGAMON ST | Owned by City - | RS-3 | 21 AUBURN GRESHAM | Verified | 7/31/1992 - |
| 20-33-117-013-0000 | 661 W 81ST ST | Owned by City - | RS-3 | 21 AUBURN GRESHAM | Unverified | - |
| 20-33-309-008-0000 | 8519 S GIVINS CT | Owned by City - | RS-3 | 21 AUBURN GRESHAM | Unverified | - |
| 20-32-418-025-0000 | 8508 S CARPENTER ST | Owned by City - | RS-3 | 21 AUBURN GRESHAM | Unverified | - |
| 20-32-430-025-0000 | 8680 S VINCENNES AVE | Owned by City - | M1-2 | 21 AUBURN GRESHAM | Unverified | |
| 25-05-225-032-0000 | 8920 S HALSTED ST | Owned by City - | RS-2 | 21 AUBURN GRESHAM | Unverified | |
| 25-05-409-014-0000 | 9246 S VINCENNES AVE | Owned by City - | C1-1 | 21 WASHINGTON HEIGHTS | Unverified | |
| 25-04-408-028-0000 | 9313 S WENTWORTH AVE | Owned by City - | RS-3 | 21 ROSELAND | Unverified | - |
| 25-09-201-004-0000 | 315 W 95TH ST | Owned by City - | B3-1 | 21 ROSELAND | Unverified | - |
| 25-09-206-015-0000 | 9523 S PERRY AVE | Owned by City - | RS-3 | 21 ROSELAND | Unverified | - |
| | | | | | | 3/20/1973 - |
| 20-33-121-048-0000 | 8143 S NORMAL AVE | Owned by City - | M1-1 | 21 CHATHAM | Partially Verified | |
| 20-32-107-037-0000 | 7946 S RACINE AVE | Owned by City - | B3-1 | 21 AUBURN GRESHAM | Partially Verified | - |
| 20-17-427-015-0000 | 9637 S CARPENTER ST | Owned by City - | RS-2 | 21 WASHINGTON HEIGHTS | Unverified | - |
| 20-33-117-015-0000 | 657 W 81ST ST | Owned by City - | RS-3 | 21 AUBURN GRESHAM | Unverified | - |
| 20-33-117-026-0000 | 700 W 81ST PL | Owned by City - | RS-3 | 21 AUBURN GRESHAM | Unverified | - |
| 20-33-121-018-0000 | 443 W 81ST ST | Owned by City - | B3-1 | 21 CHATHAM | Unverified | |
| 20-32-330-025-0000 | 8630 S RACINE AVE | Owned by City - | B3-1 | 21 AUBURN GRESHAM | Unverified | - |
| 20-33-309-025-0000 | 8428 S GILBERT CT | Owned by City - | RS-3 | 21 AUBURN GRESHAM | Unverified | - |
| 20-32-414-008-0000 | 8433 S PEORIA ST | Owned by City - | RS-3 | 21 AUBURN GRESHAM | Unverified | |
| 20-32-428-038-0000 | 8635 S MORGAN ST | Owned by City - | RS-3 | 21 AUBURN GRESHAM | Verified | 12/7/2001 - |
| 20-32-430-023-0000 | 8676 S VINCENNES AVE | Owned by City - | M1-2 | 21 AUBURN GRESHAM | Unverified | - |
| | | | | | | |

| 20-33-314-008-0000 | 8645 S VINCENNES AVE | Owned by City - | M1-1 | 21 AUBURN GRESHAM | Unverified | - |
|------------------------------------------|----------------------------------------------|------------------------------------|------------------|------------------------------------------------|--------------------------|--------------|
| 20-33-110-060-0000 | 8013 S UNION AVE | Owned by City - | RS-3 | 21 AUBURN GRESHAM | Unverified | |
| 20-33-117-002-0000 | 723 W 81ST ST | Owned by City - | RS-3 | 21 AUBURN GRESHAM | Unverified | |
| 25-05-120-006-0000 | 8929 S LOOMIS ST | Owned by City - | RT-3.5 | 21 WASHINGTON HEIGHTS | Unverified | - |
| 25-05-120-007-0000 25-05-120-009-0000 | 8935 S LOOMIS ST 8945 S LOOMIS ST | Owned by City - | RT-3.5 RT-3.5 | 21 WASHINGTON HEIGHTS 21 WASHINGTON HEIGHTS | Unverified Unverified | |
| 25-04-408-030-0000 | 9354 S LA SALLE ST | Owned by City - Owned by City - | RS-2 | 21 ROSELAND | Unverified | |
| 25-09-204-024-0000 | 9530 S LA SALLE ST | Owned by City - | RS-2 | 21 ROSELAND | Unverified | |
| 25-04-412-024-0000 | 158 W 95TH ST | Owned by City - | B1-1 | 21 ROSELAND | Partially Verified | 9/2/1970 - |
| 20-33-121-012-0000 | 8117 S NORMAL AVE | Owned by City - | RS-3 | 21 CHATHAM | Unverified | - |
| 20-32-215-019-0000 | 8002 S HALSTED ST | Owned by City - | B1-2 | 21 AUBURN GRESHAM | Unverified | |
| 20-33-311-012-0000 | 648 W 86TH ST | Owned by City - | RS-2 | 21 AUBURN GRESHAM | Unverified | - |
| 20-33-314-007-0000 | 8647 S VINCENNES AVE | Owned by City - | M1-1 | 21 AUBURN GRESHAM | Unverified | - |
| 20-32-107-029-0000 | 7932 S RACINE AVE | Owned by City - | B3-1 | 21 AUBURN GRESHAM | Unverified | |
| 25-05-409-011-0000 | 9236 S VINCENNES AVE | Owned by City - | C1-1 | 21 WASHINGTON HEIGHTS | Unverified | |
| 25-04-410-039-0000 | 9351 S PERRY AVE | Owned by City - | RS-2 | 21 ROSELAND | Unverified | |
| 25-05-111-033-0000 | 8852 S LOOMIS ST | Owned by City - | RT-3.5 | 21 AUBURN GRESHAM | Unverified | - |
| 25-09-202-041-0000 | 9546 S YALE AVE | Owned by City - | RS-2 | 21 ROSELAND | Unverified | 40/20/2004 |
| 20-32-430-026-0000 20-17-329-010-0000 | 8682 S VINCENNES AVE 8123 S LOOMIS BLVD | Owned by City - Owned by City - | M1-2 RS-3 | 21 AUBURN GRESHAM 21 AUBURN GRESHAM | Verified Unverified | 10/28/2004 - |
| 20-33-117-014-0000 | 659 W 81ST ST | Owned by City - Owned by City - | RS-3 | 21 AUBURN GRESHAM | Unverified | |
| 20-32-215-022-0000 | 8010 S HALSTED ST | Owned by City - | B1-2 | 21 AUBURN GRESHAM | Unverified | |
| 20-33-122-025-0000 | 8208 S EMERALD AVE | Owned by City - | RS-3 | 21 AUBURN GRESHAM | Unverified | |
| 20-33-308-007-0000 | 8500 S GIVINS CT | Owned by City - | RS-3 | 21 AUBURN GRESHAM | Unverified | - |
| 20-33-309-040-0000 | 8604 S VINCENNES AVE | Owned by City - | M1-2 | 21 AUBURN GRESHAM | Unverified | - |
| 20-32-415-038-0000 | 8446 S HALSTED ST | Owned by City - | C1-2 | 21 AUBURN GRESHAM | Unverified | |
| 25-05-212-030-0000 | 8830 S MORGAN ST | Owned by City - | RS-2 | 21 AUBURN GRESHAM | Verified | 9/30/1997 - |
| 25-05-409-012-0000 | 9240 S VINCENNES AVE | Owned by City - | C1-1 | 21 WASHINGTON HEIGHTS | Unverified | |
| 25-08-216-005-0000 | 9773 S RACINE AVE | Owned by City - | RS-3 | 21 WASHINGTON HEIGHTS | Unverified | - |
| 25-04-405-023-0000 | 9218 S PERRY AVE | Owned by City - | RS-2 | 21 ROSELAND | Unverified | |
| 25-04-413-023-0000 25-09-205-024-0000 | 9425 S LA SALLE ST 9528 S PERRY AVE | Owned by City - Owned by City - | RS-2 RS-3 | 21 ROSELAND 21 ROSELAND | Unverified Unverified | |
| 20-32-323-002-0000 | 8607 S ASHLAND AVE | Owned by City - | B1-1 | 21 AUBURN GRESHAM | Verified | 4/30/1999 - |
| 20-32-323-002-0000 | 662 W 81ST PL | Owned by City - | RS-3 | 21 AUBURN GRESHAM | Unverified | |
| 20-33-121-009-0000 | 459 W 81ST ST | Owned by City - | RS-3 | 21 CHATHAM | Unverified | _ |
| 20-33-309-013-0000 | 8529 S GIVINS CT | Owned by City - | RS-3 | 21 AUBURN GRESHAM | Unverified | |
| 20-32-430-027-0000 | 8684 S VINCENNES AVE | Owned by City - | M1-2 | 21 AUBURN GRESHAM | Unverified | - |
| 20-32-430-040-0000 | 8694 S VINCENNES AVE | Owned by City - | B3-1 | 21 AUBURN GRESHAM | Unverified | - |
| 20-32-107-033-0000 | 7950 S RACINE AVE | Owned by City - | B3-1 | 21 AUBURN GRESHAM | Unverified | - |
| 20-32-114-036-0000 | 8058 S ELIZABETH ST | Owned by City - | RS-3 | 21 AUBURN GRESHAM | Unverified | |
| 20-33-109-028-0000 | 720 W 81ST ST | Owned by City - | RS-3 | 21 AUBURN GRESHAM | Unverified | |
| 25-04-405-022-0000 | 9214 S PERRY AVE | Owned by City - | RS-2 | 21 ROSELAND | Unverified | |
| 25-04-409-016-0000 | 9334 S PERRY AVE | Owned by City - | RS-2 | 21 ROSELAND | Unverified | - |
| 25-05-111-034-0000 | 8854 S LOOMIS ST | Owned by City - | RT-3.5 | 21 AUBURN GRESHAM | Unverified | - |
| 25-09-201-010-0000 | 9515 S HARVARD AVE | Owned by City - | RS-2 | 21 ROSELAND | Unverified | |
| 25-05-204-012-0000 20-33-121-017-0000 | 8739 S MORGAN ST 8104 S VINCENNES AVE | Owned by City - Owned by City - | RS-2 B3-1 | 21 AUBURN GRESHAM 21 CHATHAM | Unverified Unverified | - |
| 20-33-121-017-0000 | 8012 S HALSTED ST | Owned by City - | B1-2 | 21 AUBURN GRESHAM | Unverified | |
| 20-32-403-002-0000 | 8303 S CARPENTER ST | Owned by City - | RS-3 | 21 AUBURN GRESHAM | Unverified | - |
| 20-33-306-016-0000 | 8352 S KERFOOT AVE | Owned by City - | RS-3 | 21 AUBURN GRESHAM | Unverified | - |
| 20-32-430-028-0000 | 8688 S VINCENNES AVE | Owned by City - | M1-2 | 21 AUBURN GRESHAM | Unverified | = = |
| 20-32-430-039-0000 | 8690 S VINCENNES AVE | Owned by City - | M1-2 | 21 AUBURN GRESHAM | Unverified | |
| 25-05-225-033-0000 | 8924 S HALSTED ST | Owned by City - | RS-2 | 21 AUBURN GRESHAM | Unverified | |
| 25-05-232-016-0000 | 9045 S GREEN ST | Owned by City - | M1-1 | 21 AUBURN GRESHAM | Unverified | |
| 25-05-232-017-0000 | 9057 S GREEN ST | Owned by City - | M1-1 | 21 AUBURN GRESHAM | Unverified | |
| 25-04-108-025-0000 | 8838 S EMERALD AVE | Owned by City - | RS-2 | 21 AUBURN GRESHAM | Unverified | - |
| 25-08-200-005-0000 | 1149 W 95TH ST | Owned by City - | B3-1 | 21 WASHINGTON HEIGHTS | Unverified | - |
| 25-05-111-032-0000 20-33-300-015-0000 | 8848 S LOOMIS ST 729 W 83RD ST | Owned by City - Owned by City - | RS-3 M1-2 | 21 AUBURN GRESHAM 21 AUBURN GRESHAM | Unverified Verified | 4/23/2002 - |
| 25-04-412-017-0000 | 9434 S LA SALLE ST | Owned by City - | RS-3 | 21 ROSELAND | Verified | 3/13/2003 - |
| 20-33-300-016-0000 | 8401 S HALSTED ST | Owned by City - | M1-2 | 21 AUBURN GRESHAM | Verified | 1/12/2001 - |
| 20-32-215-018-0000 | 8000 S HALSTED ST | Owned by City - | B1-2 | 21 AUBURN GRESHAM | Unverified | - |
| 20-33-309-042-0000 | 8600 S VINCENNES AVE | Owned by City - | M1-2 | 21 AUBURN GRESHAM | Unverified | |
| 20-32-430-024-0000 | 8678 S VINCENNES AVE | Owned by City - | M1-2 | 21 AUBURN GRESHAM | Unverified | - |
| 20-32-126-019-0000 | 1435 W 82ND ST | Owned by City - | RS-3 | 21 AUBURN GRESHAM | Unverified | |
| 20-33-108-027-0000 | 8044 S EMERALD AVE | Owned by City - | RS-3 | 21 AUBURN GRESHAM | Unverified | - |
| 20-33-117-003-0000 | 721 W 81ST ST | Owned by City - | RS-3 | 21 AUBURN GRESHAM | Unverified | - |
| 25-05-208-019-0000 | 8749 S GENOA AVE | Owned by City - | RS-2 RS-2 | 21 AUBURN GRESHAM | Unverified | |
| 25-06-211-048-0000 25-04-100-024-0000 | 8842 S PAULINA ST 8751 S EMERALD AVE | Owned by City - Owned by City - | RS-2 | 21 AUBURN GRESHAM 21 AUBURN GRESHAM | Unverified Unverified | |
| 25-04-202-001-0000 | 8731 S HARVARD AVE | Owned by City - | RS-2 | 21 ROSELAND | Unverified | |
| 25-04-408-020-0000 | 9334 S LA SALLE ST | Owned by City - | RS-2 | 21 ROSELAND | Unverified | _ |
| 25-04-412-010-0000 | 9445 S WENTWORTH AVE | Owned by City - | RS-3 | 21 ROSELAND | Unverified | - |
| 25-09-115-029-0000 | 9640 S EGGLESTON AVE | Owned by City - | RS-2 | 21 WASHINGTON HEIGHTS | Unverified | |
| 20-33-121-036-0000 | 8146 S VINCENNES AVE | Owned by City - | RS-3 | 21 CHATHAM | Unverified | - |
| 20-31-423-029-0000 | 1956 W 87TH ST | Owned by City - | B1-1 | 21 AUBURN GRESHAM | Partially Verified | |
| 25-06-211-039-0000 | 1710 W 89TH ST | Owned by City - | RS-2 | 21 AUBURN GRESHAM | Unverified | - |
| 20-33-314-015-0000 | 8612 S EMERALD AVE | Owned by City - | M1-1 | 21 AUBURN GRESHAM | Partially Verified | |
| 20-32-230-022-0000 20-33-121-028-0000 | 8212 S HALSTED ST 8139 S NORMAL AVE | Owned by City - Owned by City - | B1-1 RS-3 | 21 AUBURN GRESHAM 21 CHATHAM | Unverified Unverified | |
| 20-33-121-028-0000 | 8442 S HALSTED ST | Owned by City - | C1-2 | 21 AUBURN GRESHAM | Unverified | |
| 20-32-407-033-0000 | 8340 S HALSTED ST | Owned by City - | B1-1 | 21 AUBURN GRESHAM | Unverified | _ |
| 20-33-121-011-0000 | 8115 S NORMAL AVE | Owned by City - | RS-3 | 21 CHATHAM | Unverified | - |
| 25-05-227-012-0000 | 9033 S MAY ST | Owned by City - | RS-2 | 21 WASHINGTON HEIGHTS | Partially Verified | - |
| 20-32-323-001-0000 | 1551 W 86TH ST | Owned by City - | B1-1 | 21 AUBURN GRESHAM | Partially Verified | - |
| 20-33-116-015-0000 | 8139 S HALSTED ST | Owned by City - | C1-2 | 21 AUBURN GRESHAM | Unverified | - |
| 20-32-415-040-0000 | 8450 S HALSTED ST | Owned by City - | C1-2 | 21 AUBURN GRESHAM | Unverified | - |
| 20-33-120-006-0000 | 513 W 81ST ST | Owned by City - | RS-3 | 21 CHATHAM | Partially Verified | - |
| 20-33-300-013-0000 20-33-309-041-0000 | 8335 S HALSTED ST 8602 S VINCENNES AVE | Owned by City - Owned by City - | M1-2 M1-2 | 21 AUBURN GRESHAM 21 AUBURN GRESHAM | Unverified Unverified | - |
| 20-33-121-051-0000 | 501 W 81ST PL | Owned by City - | RS-3 | 21 CHATHAM | Unverified | - |
| 25-05-120-024-0000 | 8959 S LOOMIS ST | Owned by City - | RT-3.5 | 21 WASHINGTON HEIGHTS | Unverified | - |
| 20-32-230-021-0000 | 8228 S HALSTED ST | Owned by City - | B1-1 | 21 AUBURN GRESHAM | Unverified | |
| 25-04-206-024-0000 | 8861 S PRINCETON AVE | Owned by City - | RS-2 | 21 ROSELAND | Unverified | - |
| 20-33-314-006-0000 | 8651 S VINCENNES AVE | Owned by City - | M1-1 | 21 AUBURN GRESHAM | Unverified | - |
| 20-32-420-032-0000 | 8532 S SANGAMON ST | Owned by City - | RS-3 | 21 AUBURN GRESHAM | Partially Verified | - |
| 20-33-108-014-0000 | 8055 S HALSTED ST | Owned by City - | B1-2 | 21 AUBURN GRESHAM | Unverified | - |
| 20-32-426-020-0000 | 8616 S CARPENTER ST | Owned by City - | RS-3 | 21 AUBURN GRESHAM | Partially Verified | - |
| 25-05-200-010-0000 | 8721 S RACINE AVE | Owned by City - | RS-3 | 21 AUBURN GRESHAM | Partially Verified | - |
| 20-33-121-049-0000 20-33-306-039-0000 | 8144 S VINCENNES AVE 8474 S VINCENNES AVE | Owned by City - Owned by City - | RS-3 M1-2 | 21 CHATHAM 21 AUBURN GRESHAM | Unverified Unverified | - |
| 20 33 300 033 0000 | S., T. S VINCENNES AVE | Switca by City - | IVI1-2 | 22 AUDUMN UNESTIAM | Juvernieu | - |
| | | | | | | |

| 20-33-300-011-0000 | 8331 S HALSTED ST | Owned by City | - | M1-2 | 21 AUBURN GRESHAM | Unverified | - | - |
|------------------------------------------|----------------------------------------------------|--------------------------------|---|--------------|--------------------------------------------|--------------------------|---|--------------|
| 20-32-420-031-0000 | 8530 S SANGAMON ST | Owned by City | - | RS-3 | 21 AUBURN GRESHAM | Partially Verified | - | - |
| 20-32-415-039-0000 | 8448 S HALSTED ST | Owned by City | - | C1-2 | 21 AUBURN GRESHAM | Unverified | - | - |
| 25-05-232-019-0000 | 9063 S GREEN ST | Owned by City | - | M1-1 | 21 AUBURN GRESHAM | Unverified | - | - |
| 20-32-215-020-0000 | 8006 S HALSTED ST | Owned by City | - | B1-2 B1-2 | 21 AUBURN GRESHAM | Unverified Unverified | - | - |
| 20-33-108-013-0000 25-09-123-027-0000 | 8053 S HALSTED ST 9738 S EGGLESTON AVE | Owned by City Owned by City | - | RS-2 | 21 AUBURN GRESHAM 21 WASHINGTON HEIGHTS | Unverified | _ | - |
| 20-32-215-021-0000 | 8008 S HALSTED ST | Owned by City | _ | B1-2 | 21 AUBURN GRESHAM | Unverified | _ | _ |
| 25-04-206-023-0000 | 8859 S PRINCETON AVE | Owned by City | _ | RS-2 | 21 ROSELAND | Unverified | _ | _ |
| 25-05-232-020-0000 | 9065 S GREEN ST | Owned by City | _ | M1-1 | 21 AUBURN GRESHAM | Unverified | _ | _ |
| 25-04-408-021-0000 | 9342 S LA SALLE ST | Owned by City | - | RS-2 | 21 ROSELAND | Partially Verified | - | - |
| 20-33-306-025-0000 | 8378 S KERFOOT AVE | Owned by City | - | RS-3 | 21 AUBURN GRESHAM | Partially Verified | - | - |
| 20-33-120-005-0000 | 509 W 81ST ST | Owned by City | - | RS-3 | 21 CHATHAM | Partially Verified | - | - |
| 20-33-120-008-0000 | 515 W 81ST ST | Owned by City | - | RS-3 | 21 CHATHAM | Partially Verified | - | - |
| 20-33-308-026-0000 | 8622 S VINCENNES AVE | Owned by City | - | M1-2 | 21 AUBURN GRESHAM | Unverified | - | - |
| 25-05-119-028-0000 | 8902 S LOOMIS ST | Owned by City | - | B2-1.5 | 21 WASHINGTON HEIGHTS | Partially Verified | - | - |
| 20-31-423-030-0000 | 1954 W 87TH ST | Owned by City | - | B1-1 | 21 AUBURN GRESHAM | Partially Verified | - | - |
| 20-33-300-012-0000 | 8333 S HALSTED ST | Owned by City | - | M1-2 | 21 AUBURN GRESHAM | Unverified | - | - |
| 25-04-209-012-0000 | 104 W 91ST ST | Owned by City | - | M1-1 | 21 ROSELAND | Partially Verified | - | - |
| 25-08-103-022-0000 | 9605 S BISHOP ST | Owned by City | - | RS-2 | 21 WASHINGTON HEIGHTS | Unverified | - | - |
| 25-04-208-008-0000 | 8930 S HOLLAND RD | Owned by City Owned by City | - | M1-2 | 21 ROSELAND | Unverified Unverified | - | - |
| 20-31-231-029-0000 25-05-232-018-0000 | 8230 S ASHLAND AVE 9059 S GREEN ST | Owned by City | - | B1-1 M1-1 | 21 AUBURN GRESHAM 21 AUBURN GRESHAM | Unverified | _ | |
| 20-33-116-014-0000 | 8137 S HALSTED ST | Owned by City | - | C1-2 | 21 AUBURN GRESHAM | Unverified | - | |
| 16-26-102-021-0000 | 2241 S SPRINGFIELD AVE | Owned by City | _ | RT-4 | 22 SOUTH LAWNDALE | Unverified | _ | _ |
| 19-03-300-001-0000 | 4301 S CICERO AVE | Owned by City | _ | B3-1 | 22 GARFIELD RIDGE | Unverified | _ | _ |
| 16-27-401-002-0000 | 4343 W 26TH ST | Owned by City | - | B3-1 | 22 SOUTH LAWNDALE | Verified | | 7/12/1979 - |
| 16-27-204-032-0000 | 2216 S KEDVALE AVE | Owned by City | - | RS-3 | 22 NORTH LAWNDALE | Verified | | 11/14/1997 - |
| 16-27-202-008-0000 | 2217 S KOLIN AVE | Owned by City | - | B3-2 | 22 NORTH LAWNDALE | Unverified | - | - |
| 16-27-202-023-0000 | 2255 S KOLIN AVE | Owned by City | - | RT-4 | 22 NORTH LAWNDALE | Unverified | - | - |
| 19-03-300-002-0000 | 4313 S CICERO AVE | Owned by City | - | B3-1 | 22 GARFIELD RIDGE | Unverified | - | - |
| 19-03-300-003-0000 | 4325 S CICERO AVE | Owned by City | - | B3-1 | 22 GARFIELD RIDGE | Partially Verified | - | - |
| 19-04-431-026-0000 | 4620 S CICERO AVE | Owned by City | - | B3-2 | 22 GARFIELD RIDGE | Verified | | 9/30/1987 - |
| 16-26-102-010-0000 | 3837 W CERMAK RD | Owned by City | - | C1-2 | 22 SOUTH LAWNDALE | Unverified | - | - |
| 16-27-201-040-0000 | 2214 S KOLIN AVE | Owned by City | - | B3-2 | 22 NORTH LAWNDALE | Unverified | - | |
| 19-04-431-025-0000 | 4618 S CICERO AVE | Owned by City | - | B3-2 | 22 GARFIELD RIDGE | Verified | | 9/30/1987 - |
| 16-26-102-031-0000 | 2303 S SPRINGFIELD AVE | Owned by City | - | RT-4 | 22 SOUTH LAWNDALE | Unverified | - | - |
| 16-26-210-011-0000 | 3435 W 23RD ST | Owned by City | - | RT-4 | 22 SOUTH LAWNDALE | Unverified | - | - |
| 16-26-204-007-0000 | 3337 W CERMAK RD | Owned by City | - | C1-2 | 22 SOUTH LAWNDALE | Unverified | - | - |
| 16-27-201-041-0000 16-26-102-009-0000 | 2216 S KOLIN AVE 3839 W CERMAK RD | Owned by City Owned by City | - | RS-3 RT-4 | 22 NORTH LAWNDALE 22 SOUTH LAWNDALE | Unverified Unverified | - | - |
| 16-26-201-004-0000 | 2217 S DRAKE AVE | Owned by City | | C1-2 | 22 SOUTH LAWNDALE | Unverified | | |
| 16-27-202-014-0000 | 2233 S KOLIN AVE | Owned by City | _ | RS-3 | 22 NORTH LAWNDALE | Unverified | _ | _ |
| 16-27-202-022-0000 | 2251 S KOLIN AVE | Owned by City | _ | RS-3 | 22 NORTH LAWNDALE | Verified | | 3/27/1991 - |
| 16-27-401-001-0000 | 4345 W 26TH ST | Owned by City | _ | B3-1 | 22 SOUTH LAWNDALE | Verified | | 7/12/1979 - |
| 19-03-300-004-0000 | 4337 S CICERO AVE | Owned by City | - | B3-1 | 22 GARFIELD RIDGE | Partially Verified | - | |
| 16-27-203-056-0000 | 4230 W OGDEN AVE | Owned by City | - | C1-2 | 22 NORTH LAWNDALE | Unverified | - | - |
| 16-27-426-029-0000 | 3024 S TRIPP AVE | Owned by City | - | RS-3 | 22 SOUTH LAWNDALE | Unverified | - | - |
| 16-27-203-054-0000 | 4236 W OGDEN AVE | Owned by City | - | C1-2 | 22 NORTH LAWNDALE | Unverified | - | - |
| 16-27-203-057-0000 | 4228 W OGDEN AVE | Owned by City | - | C1-2 | 22 NORTH LAWNDALE | Unverified | - | - |
| 16-27-202-010-0000 | 2223 S KOLIN AVE | Owned by City | - | RS-3 | 22 NORTH LAWNDALE | Unverified | - | - |
| 19-04-421-025-0000 | 4520 S LAMON AVE | Owned by City | - | RS-2 | 22 GARFIELD RIDGE | Unverified | - | - |
| 16-27-203-055-0000 | 4232 W OGDEN AVE | Owned by City | - | C1-2 | 22 NORTH LAWNDALE | Unverified | - | - |
| 16-27-202-009-0000 | 2221 S KOLIN AVE | Owned by City | - | RS-3 | 22 NORTH LAWNDALE | Unverified | - | - |
| 16-27-203-058-0000 | 4226 W OGDEN AVE | Owned by City | - | C1-2 | 22 NORTH LAWNDALE | Unverified | - | - |
| 19-08-428-011-0000 | 5931 S ARCHER AVE | Owned by City | - | M1-1 | 23 GARFIELD RIDGE 23 GARFIELD RIDGE | Unverified Unverified | - | - |
| 19-08-428-061-0000 19-10-408-041-0000 | 5915 S ARCHER AVE 4017 W 51ST ST | Owned by City Owned by City | - | B3-1 M1-1 | 23 GARFIELD RIDGE 23 ARCHER HEIGHTS | Unverified | - | - |
| 19-17-213-029-0000 | 5640 W 57TH ST | Owned by City | - | RS-2 | 23 GARFIELD RIDGE | Unverified | - | - |
| 19-17-213-030-0000 | 5644 W 57TH ST | Owned by City | _ | RS-2 | 23 GARFIELD RIDGE | Unverified | _ | - |
| 19-17-214-002-0000 | 5651 W 56TH ST | Owned by City | _ | RS-2 | 23 GARFIELD RIDGE | Unverified | _ | _ |
| 16-23-226-017-0000 | 1547 S HOMAN AVE | Owned by City | - | RT-4 | 24 NORTH LAWNDALE | Unverified | - | - |
| 16-24-105-023-0000 | 3132 W 15TH PL | Owned by City | - | RM-5 | 24 NORTH LAWNDALE | Unverified | - | - |
| 16-24-103-026-0000 | 1326 S ALBANY AVE | Owned by City | - | RM-5 | 24 NORTH LAWNDALE | Partially Verified | | 12/28/1999 - |
| 16-22-225-026-0000 | 1524 S TRIPP AVE | Owned by City | - | RT-4 | 24 NORTH LAWNDALE | Unverified | - | - |
| 16-22-228-011-0000 | 1531 S KEDVALE AVE | Owned by City | - | RT-4 | 24 NORTH LAWNDALE | Unverified | - | - |
| 16-22-219-007-0000 | 1417 S KEELER AVE | Owned by City | - | RT-4 | 24 NORTH LAWNDALE | Unverified | - | - |
| 16-14-426-005-0000 | 3545 W GRENSHAW ST | Owned by City | - | RT-4 | 24 NORTH LAWNDALE | Unverified | - | - |
| 16-14-426-020-0000 | 1142 S ST LOUIS AVE | Owned by City | - | PD 793 | 24 NORTH LAWNDALE | Unverified | - | - |
| 16-14-426-033-0000 | 3512 W ROOSEVELT RD | Owned by City | - | PD 793 | 24 NORTH LAWNDALE | Unverified | - | = |
| 16-15-427-012-0000 16-23-317-011-0000 | 4129 W GRENSHAW ST 2125 S PULASKI RD | Owned by City Owned by City | - | C1-2 B3-2 | 24 NORTH LAWNDALE 24 NORTH LAWNDALE | Unverified Unverified | - | - |
| 16-23-322-035-0000 | 3700 W OGDEN AVE | Owned by City | | C1-2 | 24 NORTH LAWNDALE | Unverified | | |
| 16-23-417-035-0000 | 1960 S TRUMBULL AVE | Owned by City | _ | RT-4 | 24 NORTH LAWNDALE | Unverified | - | - |
| 16-23-419-016-0000 | 1949 S HOMAN AVE | Owned by City | - | RT-4 | 24 NORTH LAWNDALE | Unverified | - | - |
| 16-24-304-018-0000 | 1951 S TROY ST | Owned by City | - | C1-2 | 24 NORTH LAWNDALE | Unverified | - | - |
| 16-23-419-015-0000 | 1941 S HOMAN AVE | Owned by City | - | RT-4 | 24 NORTH LAWNDALE | Unverified | - | - |
| 16-24-309-013-0000 | 3031 W CULLERTON ST | Owned by City | - | RT-4 | 24 SOUTH LAWNDALE | Unverified | - | - |
| 16-24-303-010-0000 | 1925 S KEDZIE AVE | Owned by City | - | B3-2 | 24 NORTH LAWNDALE | Unverified | - | - |
| 16-23-419-022-0000 | 1908 S CHRISTIANA AVE | Owned by City | - | RT-4 | 24 NORTH LAWNDALE | Unverified | - | - |
| 16-23-422-023-0000 | 1902 S KEDZIE AVE | Owned by City | - | B3-2 | 24 NORTH LAWNDALE | Unverified | - | - |
| 16-23-421-021-0000 | 1900 S SAWYER AVE | Owned by City | - | RT-4 | 24 NORTH LAWNDALE | Unverified | - | - |
| 16-23-400-097-0000 | 3536 W OGDEN AVE | Owned by City | - | C1-2 | 24 NORTH LAWNDALE | Unverified | - | - |
| 16-24-304-020-0000 | 1900 S ALBANY AVE | Owned by City | - | RT-4 | 24 NORTH LAWNDALE | Verified | | 2/3/1998 - |
| 16-24-302-038-0000 | 1855 S TROY ST | Owned by City | - | RT-4 | 24 NORTH LAWNDALE | Verified | | 9/7/1977 - |
| 16-23-400-040-0000 16-23-400-038-0000 | 1845 S CENTRAL PARK AVE 1841 S CENTRAL PARK AVE | Owned by City Owned by City | - | RT-4 RT-4 | 24 NORTH LAWNDALE 24 NORTH LAWNDALE | Unverified Unverified | - | - |
| 16-23-413-033-0000 | 1832 S SAWYER AVE | Owned by City | _ | RT-4 | 24 NORTH LAWNDALE | Unverified | _ | - |
| 16-23-409-014-0000 | 1810 S TRUMBULL AVE | Owned by City | _ | RT-4 | 24 NORTH LAWNDALE | Verified | | 9/29/1982 - |
| 16-23-404-054-0000 | 3350 W OGDEN AVE | Owned by City | - | C1-2 | 24 NORTH LAWNDALE | Unverified | - | |
| 16-23-227-023-0000 | 1559 S CHRISTIANA AVE | Owned by City | - | B3-2 | 24 NORTH LAWNDALE | Unverified | - | - |
| 16-14-422-010-0000 | 3519 W FILLMORE ST | Owned by City | - | M1-2 | 24 NORTH LAWNDALE | Unverified | - | - |
| 16-14-422-015-0000 | 3542 W GRENSHAW ST | Owned by City | - | RT-4 | 24 NORTH LAWNDALE | Unverified | - | - |
| 16-24-103-024-0000 | 1320 S ALBANY AVE | Owned by City | - | RM-5 | 24 NORTH LAWNDALE | Unverified | - | - |
| 16-24-104-012-0000 | 3146 W 15TH ST | Owned by City | - | RM-5 | 24 NORTH LAWNDALE | Unverified | - | - |
| 16-24-104-014-0000 | 3142 W 15TH ST | Owned by City | - | RM-5 | 24 NORTH LAWNDALE | Unverified | - | - |
| 16-23-300-005-0000 | 3945 W 16TH ST | Owned by City | Υ | B3-2 | 24 NORTH LAWNDALE | Partially Verified | - | - |
| 16-24-301-005-0000 | 3151 W OGDEN AVE | Owned by City | - | B3-2 | 24 NORTH LAWNDALE | Unverified | - | Ē |
| 16-23-305-008-0000 | 1621 S RIDGEWAY AVE | Owned by City | - | RT-4 | 24 NORTH LAWNDALE | Unverified | - | - |
| 16-24-100-030-0000 | 1222 S TROY ST | Owned by City | - | RM-5 | 24 NORTH LAWNDALE | Verified | | 6/23/1998 - |
| 16-23-307-036-0000 | 1650 S CENTRAL PARK AVE | Owned by City | - | RT-4 | 24 NORTH LAWNDALE | Unverified | | - |
| | | | | | | | | |

| 16-24-101-025-0000 | 1255 S TROY ST | Owned by City - | RM-5 | 24 NORTH LAWNDALE | Unverified | - |
|-----------------------------------------------------------------------------------------------------------------------------------------------------------------------------------------------------------------------------------------------------------------|------------------------------------------------------------------------------------------------------------------------------------------------------------------------------------------------------------------------|-------------------------------------------------------------------------------------------------------------------------------------------------------------------------------------------------------------------|--------------------------------------------------------------------------------------|-------------------------------------------------------------------------------------------------------------------------------------------------------------------------------------------------------------------------------------------|---------------------------------------------------------------------------------------------------------------------------------------------|----------------------------|
| 16-24-102-025-0000 | 1320 S TROY ST | Owned by City - | RM-5 | 24 NORTH LAWNDALE | Unverified | - |
| 16-23-226-014-0000 | 1539 S HOMAN AVE | Owned by City - | RT-4 | 24 NORTH LAWNDALE | Partially Verified | - |
| 16-23-227-004-0000 16-23-229-003-0000 | 1511 S CHRISTIANA AVE 1509 S SAWYER AVE | Owned by City - | RT-4 RT-4 | 24 NORTH LAWNDALE 24 NORTH LAWNDALE | Partially Verified | - |
| | | Owned by City - Owned by City - | RT-4 | 24 NORTH LAWNDALE | Partially Verified Partially Verified | - |
| 16-23-226-001-0000 16-24-105-020-0000 | 1503 S HOMAN AVE 3140 W 15TH PL | Owned by City - Owned by City - | RM-5 | 24 NORTH LAWNDALE | Partially Verified | |
| 16-23-218-001-0000 | 3357 W DOUGLAS BLVD | Owned by City - | RT-4 | 24 NORTH LAWNDALE | Partially Verified | |
| 16-23-410-011-0000 | 3412 W OGDEN AVE | Owned by City - | C1-2 | 24 NORTH LAWNDALE | Verified Verified | 11/5/1996 - |
| 16-22-219-010-0000 | 1427 S KEELER AVE | Owned by City - | RT-4 | 24 NORTH LAWNDALE | Verified | 9/25/1996 - |
| 16-23-422-012-0000 | 1931 S SAWYER AVE | Owned by City - | RT-4 | 24 NORTH LAWNDALE | Partially Verified | |
| 16-23-400-091-0000 | 3556 W OGDEN AVE | Owned by City - | C1-2 | 24 NORTH LAWNDALE | Partially Verified | _ |
| 16-23-400-079-0000 | 1830 S DRAKE AVE | Owned by City - | RT-4 | 24 NORTH LAWNDALE | Partially Verified | - |
| 16-23-312-035-0000 | 1822 S RIDGEWAY AVE | Owned by City - | RT-4 | 24 NORTH LAWNDALE | Partially Verified | - |
| 16-23-404-059-0000 | 1607 S HOMAN AVE | Owned by City - | RT-4 | 24 NORTH LAWNDALE | Partially Verified | |
| 16-23-406-007-0000 | 1617 S SPAULDING AVE | Owned by City - | RT-4 | 24 NORTH LAWNDALE | Partially Verified | |
| 16-23-227-043-0000 | 1558 S SPAULDING AVE | Owned by City - | B3-2 | 24 NORTH LAWNDALE | Partially Verified | |
| 16-23-228-043-0000 | 1554 S SAWYER AVE | Owned by City - | B3-2 | 24 NORTH LAWNDALE | Partially Verified | - |
| 16-24-103-017-0000 | 1300 S ALBANY AVE | Owned by City - | RM-5 | 24 NORTH LAWNDALE | Verified | 10/15/2004 - |
| 16-23-221-010-0000 | 1425 S SAWYER AVE | Owned by City - | RT-4 | 24 NORTH LAWNDALE | Partially Verified | 5/3/1980 - |
| 16-13-312-037-0000 | 3118 W ARTHINGTON ST | Owned by City - | RT-4 | 24 EAST GARFIELD PARK | Unverified | |
| 16-14-309-021-0000 | 3952 W POLK ST | Owned by City - | B3-2 | 24 WEST GARFIELD PARK | Unverified | |
| 16-13-308-026-0000 | 3103 W LEXINGTON ST | Owned by City - | RT-4 | 24 EAST GARFIELD PARK | Unverified | - |
| 16-22-203-032-0000 | 1228 S KEELER AVE | Owned by City - | RT-4 | 24 NORTH LAWNDALE | Unverified | - |
| 16-15-415-012-0000 | 1018 S KILDARE AVE | Owned by City - | M2-2 | 24 NORTH LAWNDALE | Unverified | |
| 16-14-310-038-0000 | 744 S INDEPENDENCE BLVD | Owned by City - | RM-5 | 24 WEST GARFIELD PARK | Verified | 1/6/1999 - |
| 16-22-215-026-0000 16-14-313-044-0000 | 1316 S PULASKI RD 3908 W ARTHINGTON ST | Owned by City - Owned by City - | C1-2 RT-4 | 24 NORTH LAWNDALE 24 WEST GARFIELD PARK | Unverified Unverified | - |
| | | | | | Unverified | - |
| 16-24-103-022-0000 16-22-109-039-0000 | 1316 S ALBANY AVE 1446 S KENNETH AVE | Owned by City - Owned by City - | RM-5 RT-4 | 24 NORTH LAWNDALE 24 NORTH LAWNDALE | Unverified | - |
| 16-22-110-039-0000 | 1404 S KOSTNER AVE | Owned by City - | RT-4 | 24 NORTH LAWNDALE | Unverified | - |
| 16-22-115-034-0000 | 1544 S KILBOURN AVE | Owned by City - | RT-4 | 24 NORTH LAWNDALE | Unverified | |
| 16-22-413-027-0000 | 1812 S PULASKI RD | Owned by City - | C1-2 | 24 NORTH LAWNDALE | Unverified | |
| 16-22-420-036-0000 | 2004 S PULASKI RD | Owned by City - | B3-2 | 24 NORTH LAWNDALE | Unverified | |
| 16-22-206-008-0000 | 1221 S KARLOV AVE | Owned by City - | RT-4 | 24 NORTH LAWNDALE | Unverified | |
| 16-14-318-008-0000 | 3843 W ARTHINGTON ST | Owned by City - | RT-4 | 24 WEST GARFIELD PARK | Unverified | |
| 16-15-117-018-0000 | 4626 W VAN BUREN ST | Owned by City - | M1-2 | 24 AUSTIN | Unverified | _ |
| 16-15-117-020-0000 | 4622 W VAN BUREN ST | Owned by City - | M1-2 | 24 AUSTIN | Unverified | _ |
| 16-15-117-021-0000 | 4620 W VAN BUREN ST | Owned by City - | M1-2 | 24 AUSTIN | Unverified | _ |
| 16-15-117-023-0000 | 4612 W VAN BUREN ST | Owned by City - | RM-6 | 24 AUSTIN | Unverified | _ |
| 16-22-116-020-0000 | 1506 S KENNETH AVE | Owned by City - | RT-4 | 24 NORTH LAWNDALE | Unverified | _ |
| 16-14-404-027-0000 | 3540 W LEXINGTON ST | Owned by City - | RT-4 | 24 EAST GARFIELD PARK | Unverified | _ |
| 16-15-312-010-0000 | 4737 W ARTHINGTON ST | Owned by City - | M1-2 | 24 AUSTIN | Unverified | _ |
| 16-22-117-030-0000 | 1536 S KOSTNER AVE | Owned by City - | RT-4 | 24 NORTH LAWNDALE | Unverified | - |
| 16-14-407-005-0000 | 3247 W FLOURNOY ST | Owned by City - | RT-4 | 24 EAST GARFIELD PARK | Unverified | |
| 16-23-420-021-0000 | 1959 S CHRISTIANA AVE | Owned by City - | RT-4 | 24 NORTH LAWNDALE | Unverified | |
| 16-24-300-001-0000 | 1603 S KEDZIE AVE | Owned by City - | B1-1 | 24 NORTH LAWNDALE | Unverified | |
| 16-24-105-022-0000 | 3134 W 15TH PL | Owned by City - | RM-5 | 24 NORTH LAWNDALE | Unverified | |
| 16-14-403-037-0000 | 3208 W FLOURNOY ST | Owned by City - | B3-2 | 24 EAST GARFIELD PARK | Verified | 6/30/1971 - |
| 16-15-422-041-0000 | 1122 S KEELER AVE | Owned by City - | RT-4 | 24 NORTH LAWNDALE | Verified | 2/14/1975 - |
| 16-22-223-023-0000 | 1518 S KOLIN AVE | Owned by City - | RT-4 | 24 NORTH LAWNDALE | Unverified | - |
| 16-14-303-003-0000 | 617 S INDEPENDENCE BLVD | Owned by City - | B3-3 | 24 EAST GARFIELD PARK | Unverified | - |
| 16-22-225-025-0000 | 1522 S TRIPP AVE | Owned by City - | RT-4 | 24 NORTH LAWNDALE | Unverified | - |
| 16-14-426-021-0000 | 3558 W ROOSEVELT RD | Owned by City - | M1-1 | 24 NORTH LAWNDALE | Unverified | |
| 16-14-426-022-0000 | 3554 W ROOSEVELT RD | Owned by City - | M1-1 | 24 NORTH LAWNDALE | Unverified | |
| 16-23-313-004-0000 | 1811 S RIDGEWAY AVE | Owned by City - | RT-4 | 24 NORTH LAWNDALE | Unverified | |
| 16-23-129-035-0000 | 1540 S CENTRAL PARK AVE | Owned by City - | RT-4 | 24 NORTH LAWNDALE | Unverified | |
| 16-23-321-031-0000 | 1930 S RIDGEWAY AVE | Owned by City - | RT-4 | 24 NORTH LAWNDALE | Unverified | |
| 16-23-420-038-0000 | 1946 S SPAULDING AVE | Owned by City - | RT-4 | 24 NORTH LAWNDALE | Unverified | |
| 16-23-316-004-0000 | 1909 S PULASKI RD | Owned by City - | B3-2 | 24 NORTH LAWNDALE | Unverified | |
| 16-24-304-028-0000 | 1930 S ALBANY AVE | Owned by City - | RT-4 | 24 NORTH LAWNDALE | Verified | 10/18/1976 - |
| 16-23-421-023-0000 | 1904 S SAWYER AVE | Owned by City - | RT-4 | 24 NORTH LAWNDALE | Verified Unverified | 8/5/1986 - |
| 16-23-422-024-0000 | 1906 S KEDZIE AVE | Owned by City - | B3-2 | 24 NORTH LAWNDALE | Unverified | - |
| 16-23-311-043-0000 16-23-408-040-0000 | 1848 S HAMLIN AVE 3516 W OGDEN AVE | Owned by City - Owned by City - | RT-4 C1-2 | 24 NORTH LAWNDALE 24 NORTH LAWNDALE | Unverified | - |
| 16-23-309-006-0000 | 1815 S HARDING AVE | | RT-4 | 24 NORTH LAWNDALE | Unverified | - |
| 16-23-406-027-0000 | 3262 W OGDEN AVE | Owned by City - Owned by City - | C1-2 | 24 NORTH LAWNDALE | Unverified | - |
| 16-23-406-029-0000 | 3254 W OGDEN AVE | | C1-2 | 24 NORTH LAWNDALE | Unverified | - |
| 16-23-406-033-0000 | 3244 W OGDEN AVE | Owned by City - Owned by City - | C1-2 C1-2 | 24 NORTH LAWNDALE | Unverified | - |
| 16-23-406-008-0000 | 1621 S SPAULDING AVE | Owned by City - | RT-4 | 24 NORTH LAWNDALE | Unverified | |
| 16-23-406-019-0000 | 1608 S SAWYER AVE | Owned by City - | RT-4 | 24 NORTH LAWNDALE | Unverified | |
| 16-23-229-022-0000 | 1559 S SAWYER AVE | Owned by City - | B3-2 | 24 NORTH LAWNDALE | Unverified | _ |
| 16-23-226-018-0000 | 1549 S HOMAN AVE | Owned by City - | RT-4 | 24 NORTH LAWNDALE | Unverified | _ |
| 16-14-422-003-0000 | 1113 S CENTRAL PARK AVE | Owned by City - | RT-4 | 24 NORTH LAWNDALE | Unverified | - |
| 16-15-425-014-0000 | 4326 W ROOSEVELT RD | Owned by City - | PD 1352 | 24 NORTH LAWNDALE | Unverified | _ |
| 16-15-415-017-0000 | 1133 S KOSTNER AVE | Owned by City - | PD 1352 | 24 NORTH LAWNDALE | Unverified | - |
| 16-15-416-026-0000 | 4218 W TAYLOR ST | Owned by City - | M1-2 | 24 WEST GARFIELD PARK | Unverified | - |
| 16-15-417-037-0000 | 4114 W TAYLOR ST | Owned by City - | M1-1 | 24 WEST GARFIELD PARK | Unverified | |
| 16-15-422-014-0000 | 4225 W FILLMORE ST | Owned by City - | RT-4 | 24 NORTH LAWNDALE | Unverified | - |
| 16-23-125-006-0000 | 1519 S AVERS AVE | Owned by City - | RT-4 | 24 NORTH LAWNDALE | Unverified | |
| 16-23-220-013-0000 | 1429 S SPAULDING AVE | Owned by City - | RT-4 | 24 NORTH LAWNDALE | Unverified | - |
| 16-23-304-017-0000 | 1649 S HAMLIN AVE | Owned by City - | RT-4 | 24 NORTH LAWNDALE | Unverified | - |
| 16-23-304-024-0000 | 1610 S RIDGEWAY AVE | Owned by City - | RT-4 | 24 NORTH LAWNDALE | Unverified | |
| 16-24-101-018-0000 | 1229 S TROY ST | Owned by City - | RM-5 | 24 NORTH LAWNDALE | Verified | 6/8/1987 - |
| 16-23-106-003-0000 | 3621 W ROOSEVELT RD | Owned by City - | B3-2 | 24 NORTH LAWNDALE | Unverified | - |
| | 1435 S AVERS AVE | Owned by City - | RT-4 | 24 NORTH LAWNDALE | Unverified | - |
| 16-23-117-012-0000 | | Owned by City - | RT-4 | 24 NORTH LAWNDALE | Unverified | = |
| 16-23-121-026-0000 | 1432 S CENTRAL PARK AVE | | RM-5 | 24 NORTH LAWNDALE | Unverified | - |
| 16-23-121-026-0000 16-24-101-039-0000 | 1248 S ALBANY AVE | Owned by City - | | | | |
| 16-23-121-026-0000 16-24-101-039-0000 16-23-214-006-0000 | 1248 S ALBANY AVE 1417 S CENTRAL PARK AVE | Owned by City - | RT-4 | 24 NORTH LAWNDALE | Unverified | - |
| 16-23-121-026-0000 16-24-101-039-0000 16-23-214-006-0000 16-23-214-010-0000 | 1248 S ALBANY AVE 1417 S CENTRAL PARK AVE 1429 S CENTRAL PARK AVE | Owned by City - Owned by City - | RT-4 RT-4 | 24 NORTH LAWNDALE | Unverified | - |
| 16-23-121-026-0000 16-24-101-039-0000 16-23-214-006-0000 16-23-214-010-0000 16-23-107-005-0000 | 1248 S ALBANY AVE 1417 S CENTRAL PARK AVE 1429 S CENTRAL PARK AVE 1323 S PULASKI RD | Owned by City - Owned by City - Owned by City - | RT-4 RT-4 RT-4 | 24 NORTH LAWNDALE 24 NORTH LAWNDALE | Unverified Unverified | |
| 16-23-121-026-0000 16-24-101-039-0000 16-23-214-006-0000 16-23-214-010-0000 16-23-107-005-0000 16-23-108-026-0000 | 1248 S ALBANY AVE 1417 S CENTRAL PARK AVE 1429 S CENTRAL PARK AVE 1323 S PULASKI RD 1330 S SPRINGFIELD AVE | Owned by City - Owned by City - Owned by City - Owned by City - | RT-4 RT-4 RT-4 RT-4 | 24 NORTH LAWNDALE 24 NORTH LAWNDALE 24 NORTH LAWNDALE | Unverified Unverified Unverified | |
| 16-23-121-026-0000 16-24-101-039-0000 16-23-214-09-0000 16-23-214-010-0000 16-23-107-005-0000 16-23-108-026-0000 16-23-221-029-0000 | 1248 S ALBANY AVE 1417 S CENTRAL PARK AVE 1429 S CENTRAL PARK AVE 1323 S PULASKI RD 1330 S SPRINGFIELD AVE 1438 S KEDZIE AVE | Owned by City - | RT-4 RT-4 RT-4 RT-4 B3-2 | 24 NORTH LAWNDALE 24 NORTH LAWNDALE 24 NORTH LAWNDALE 24 NORTH LAWNDALE | Unverified Unverified Unverified Partially Verified | |
| 16-23-121-026-0000 16-24-101-039-0000 16-23-214-006-0000 16-23-214-010-0000 16-23-107-005-0000 16-23-2108-026-0000 16-23-221-029-0000 16-23-221-029-0000 | 1248 S ALBANY AVE 1417 S CENTRAL PARK AVE 1429 S CENTRAL PARK AVE 1323 S PULASKI RD 1330 S SPRINGFIELD AVE 1438 S KEDZIE AVE 1436 S SPAULDING AVE | Owned by City - | RT-4 RT-4 RT-4 RT-4 B3-2 RT-4 | 24 NORTH LAWNDALE | Unverified Unverified Unverified Partially Verified Partially Verified | |
| 16-23-121-026-0000 16-24-101-039-0000 16-23-214-006-0000 16-23-214-010-0000 16-23-108-026-0000 16-23-108-026-0000 16-23-221-029-0000 16-23-221-029-0000 16-23-221-015-0000 | 1248 S ALBANY AVE 1417 S CENTRAL PARK AVE 1429 S CENTRAL PARK AVE 1323 S PULASKI RD 1330 S SPRINGFIELD AVE 1438 S KEDZIE AVE 1436 S SPAULDING AVE 1437 S SAWYER AVE | Owned by City | RT-4 RT-4 RT-4 RT-4 B3-2 RT-4 RT-4 | 24 NORTH LAWNDALE | Unverified Unverified Unverified Partially Verified Partially Verified Partially Verified | |
| 16-23-121-026-0000 16-24-101-039-0000 16-23-214-006-0000 16-23-214-010-0000 16-23-107-005-0000 16-23-108-026-0000 16-23-221-029-0000 16-23-219-028-0000 16-23-219-028-0000 16-23-219-038-0000 16-23-219-038-0000 | 1248 S ALBANY AVE 1417 S CENTRAL PARK AVE 1429 S CENTRAL PARK AVE 1323 S PULASKI RD 1330 S SPRINGFIELD AVE 1438 S KEDZIE AVE 1436 S SPAULDING AVE 1437 S SAWYER AVE 1310 S ALBANY AVE | Owned by City - | RT-4 RT-4 RT-4 RT-4 B3-2 RT-4 RT-4 | 24 NORTH LAWNDALE | Unverified Unverified Unverified Partially Verified Partially Verified Partially Verified Partially Verified | |
| 16-23-121-026-0000 16-24-101-039-0000 16-23-214-006-0000 16-23-214-010-0000 16-23-108-026-0000 16-23-210-029-0000 16-23-221-015-0000 16-23-221-015-0000 16-24-103-020-0000 16-24-101-014-0000 | 1248 S ALBANY AVE 1417 S CENTRAL PARK AVE 1429 S CENTRAL PARK AVE 1323 S PULASKI RD 1330 S SPRINGFIELD AVE 1438 S KEDZIE AVE 1436 S SPAULDING AVE 1437 S SAWYER AVE 1310 S ALBANY AVE 1225 S TROY ST | Owned by City | RT-4 RT-4 RT-4 RT-4 B3-2 RT-4 RT-4 RM-5 | 24 NORTH LAWNDALE | Unverified Unverified Unverified Partially Verified Partially Verified Partially Verified Partially Verified Verified | |
| 16-23-121-026-0000 16-24-101-039-0000 16-23-214-006-0000 16-23-214-010-0000 16-23-108-026-0000 16-23-108-026-0000 16-23-221-029-0000 16-23-221-015-0000 16-23-221-015-0000 16-24-103-020-0000 16-24-103-020-0000 16-24-103-020-0000 16-24-103-020-0000 | 1248 S ALBANY AVE 1417 S CENTRAL PARK AVE 1429 S CENTRAL PARK AVE 1323 S PULASKI RD 1330 S SPRINGFIELD AVE 1438 S KEDZIE AVE 1436 S SPAULDING AVE 1437 S SAWYER AVE 1310 S ALBANY AVE 1225 S TROY ST 1310 S PULASKI RD | Owned by City | RT-4 RT-4 RT-4 RT-4 B3-2 RT-4 RT-4 RM-5 RM-5 C1-2 | 24 NORTH LAWNDALE | Unverified Unverified Unverified Partially Verified Partially Verified Partially Verified Verified Verified Verified | |
| 16-23-121-026-0000 16-24-101-039-0000 16-23-214-006-0000 16-23-214-010-0000 16-23-107-005-0000 16-23-107-005-0000 16-23-219-005-0000 16-23-219-028-0000 16-23-219-028-0000 16-24-103-00000 16-24-103-00000 16-24-103-00000 16-22-18-026-0000 16-22-218-026-0000 | 1248 S ALBANY AVE 1417 S CENTRAL PARK AVE 1429 S CENTRAL PARK AVE 1323 S PULASKI RD 1330 S SPRINGFIELD AVE 1438 S KEDZIE AVE 1436 S SPAULDING AVE 1437 S SAWYER AVE 1210 S ALBANY AVE 1225 S TROY ST 1310 S PULASKI RD | Owned by City | RT-4 RT-4 RT-4 RT-4 B3-2 RT-4 RT-4 RM-5 | 24 NORTH LAWNDALE | Unverified Unverified Unverified Partially Verified Partially Verified Partially Verified Partially Verified Verified Unverified Unverified | 3/30/1978 - 3/14/2006 - |
| 16-23-121-026-0000 16-24-101-039-0000 16-23-214-006-0000 16-23-214-010-0000 16-23-108-026-0000 16-23-108-026-0000 16-23-221-029-0000 16-23-221-015-0000 16-23-221-015-0000 16-24-103-020-0000 16-24-103-020-0000 16-24-103-020-0000 16-24-103-020-0000 | 1248 S ALBANY AVE 1417 S CENTRAL PARK AVE 1429 S CENTRAL PARK AVE 1323 S PULASKI RD 1330 S SPRINGFIELD AVE 1438 S KEDZIE AVE 1436 S SPAULDING AVE 1437 S SAWYER AVE 1310 S ALBANY AVE 1225 S TROY ST 1310 S PULASKI RD | Owned by City | RT-4 RT-4 RT-4 RT-4 B3-2 RT-4 RT-4 RM-5 RM-5 C1-2 RT-4 | 24 NORTH LAWNDALE | Unverified Unverified Unverified Partially Verified Partially Verified Partially Verified Verified Verified Verified | |

| 16-23-422-008-0000 | 1921 S SAWYER AVE | Owned by City | - | RT-4 | 24 NORTH LAWNDALE | Partially Verified | - |
|------------------------------------------|------------------------------------------------|--------------------------------|---|--------------|--------------------------------------------|------------------------------------------|--------------|
| 16-23-424-009-0000 | 2121 S TRUMBULL AVE | Owned by City | - | RT-4 | 24 SOUTH LAWNDALE | Partially Verified | - |
| 16-23-412-013-0000 | 1835 S CHRISTIANA AVE | Owned by City | - | RT-4 | 24 NORTH LAWNDALE | Partially Verified | - |
| 16-23-400-041-0000 16-23-311-002-0000 | 1849 S CENTRAL PARK AVE 1807 S AVERS AVE | Owned by City Owned by City | - | RT-4 RT-4 | 24 NORTH LAWNDALE 24 NORTH LAWNDALE | Partially Verified | - |
| | | | - | RT-4 | | Partially Verified | 11/9/1989 - |
| 16-22-204-032-0000 16-13-316-030-0000 | 1238 S KEDVALE AVE 3138 W TAYLOR ST | Owned by City Owned by City | - | C1-2 | 24 NORTH LAWNDALE 24 EAST GARFIELD PARK | Verified Unverified | 11/3/1305 |
| 16-15-400-025-0000 | 4326 W FLOURNOY ST | Owned by City | - | RS-3 | 24 WEST GARFIELD PARK | Unverified | |
| 16-15-409-002-0000 | 4219 W FIFTH AVE | Owned by City | - | RT-4 | 24 WEST GARFIELD PARK | Unverified | |
| 16-22-202-007-0000 | 4243 W ROOSEVELT RD | | - | C1-2 | 24 NORTH LAWNDALE | Unverified | - |
| 16-22-202-007-0000 | 1356 S KEELER AVE | Owned by City Owned by City | - | RT-4 | 24 NORTH LAWNDALE 24 NORTH LAWNDALE | Unverified | - |
| 16-22-211-044-0000 | 1358 S KEELER AVE | Owned by City | | RT-4 | 24 NORTH LAWNDALE | Unverified | |
| 16-14-324-039-0000 | 1104 S INDEPENDENCE BLVD | Owned by City | | RT-4 | 24 NORTH LAWNDALE | Unverified | |
| 16-22-109-017-0000 | 1445 S KILBOURN AVE | Owned by City | - | RT-4 | 24 NORTH LAWNDALE | Unverified | |
| 16-22-109-018-0000 | 1449 S KILBOURN AVE | Owned by City | | RT-4 | 24 NORTH LAWNDALE | Unverified | |
| 16-14-328-041-0000 | 3712 W ROOSEVELT RD | Owned by City | | C1-2 | 24 NORTH LAWNDALE | Unverified | |
| 16-24-102-024-0000 | 1316 S TROY ST | Owned by City | | RM-5 | 24 NORTH LAWNDALE | Unverified | |
| 16-24-100-020-0000 | 1243 S KEDZIE AVE | Owned by City | _ | B3-3 | 24 NORTH LAWNDALE | Unverified | |
| 16-22-115-028-0000 | 1530 S KILBOURN AVE | Owned by City | | RT-4 | 24 NORTH LAWNDALE | Unverified | |
| 16-23-100-008-0000 | 3939 W ROOSEVELT RD | Owned by City | | B3-2 | 24 NORTH LAWNDALE | Unverified | |
| 16-14-320-020-0000 | 1012 S INDEPENDENCE BLVD | Owned by City | | B1-1 | 24 NORTH LAWNDALE | Unverified | |
| 16-14-401-018-0000 | 3401 W HARRISON ST | Owned by City | _ | M1-3 | 24 EAST GARFIELD PARK | Unverified | |
| 16-15-310-039-0000 | 4710 W ARTHINGTON ST | Owned by City | _ | M1-2 | 24 AUSTIN | Unverified | |
| 16-15-312-038-0000 | 917 S CICERO AVE | Owned by City | - | M1-2 | 24 AUSTIN | Unverified | _ |
| 16-23-103-003-0000 | 3819 W ROOSEVELT RD | Owned by City | - | B3-2 | 24 NORTH LAWNDALE | Unverified | _ |
| 16-23-103-012-0000 | 1237 S AVERS AVE | Owned by City | - | RT-4 | 24 NORTH LAWNDALE | Unverified | _ |
| 16-23-103-031-0000 | 1248 S INDEPENDENCE BLVD | Owned by City | - | RT-4 | 24 NORTH LAWNDALE | Unverified | _ |
| 16-23-101-043-0000 | 1254 S SPRINGFIELD AVE | Owned by City | - | RT-4 | 24 NORTH LAWNDALE | Verified | 11/1/1991 - |
| 16-13-325-029-0000 | 1128 S ALBANY AVE | Owned by City | - | RT-4 | 24 NORTH LAWNDALE | Partially Verified | 8/23/1977 - |
| 16-24-303-002-0000 | 1903 S KEDZIE AVE | Owned by City | - | B3-2 | 24 NORTH LAWNDALE | Verified | 6/26/2002 - |
| 16-24-106-030-0000 | 3122 W 16TH ST | Owned by City | - | RM-5 | 24 NORTH LAWNDALE | Unverified | - |
| 16-23-228-001-0000 | 1501 S SPAULDING AVE | Owned by City | - | RT-4 | 24 NORTH LAWNDALE | Unverified | - |
| 16-22-211-024-0000 | 1302 S KEELER AVE | Owned by City | - | C1-2 | 24 NORTH LAWNDALE | Verified | 7/17/2003 - |
| 16-22-221-019-0000 | 1449 S KARLOV AVE | Owned by City | - | RT-4 | 24 NORTH LAWNDALE | Unverified | - |
| 16-22-224-012-0000 | 1533 S KOLIN AVE | Owned by City | _ | RT-4 | 24 NORTH LAWNDALE | Unverified | _ |
| 16-23-314-057-0000 | 1854 S MILLARD AVE | Owned by City | _ | RT-4 | 24 NORTH LAWNDALE | Unverified | _ |
| 16-23-216-013-0000 | 1443 S ST LOUIS AVE | Owned by City | - | RT-4 | 24 NORTH LAWNDALE | Verified | 8/20/1992 - |
| 16-23-312-037-0000 | 1828 S RIDGEWAY AVE | Owned by City | _ | RT-4 | 24 NORTH LAWNDALE | Unverified | |
| 16-15-311-024-0000 | 4711 W ARTHINGTON ST | Owned by City | _ | M1-2 | 24 AUSTIN | Verified | 5/18/2000 - |
| 16-23-317-003-0000 | 2107 S PULASKI RD | Owned by City | _ | B3-2 | 24 NORTH LAWNDALE | Unverified | |
| 16-24-303-020-0000 | 1957 S KEDZIE AVE | Owned by City | _ | B3-2 | 24 NORTH LAWNDALE | Unverified | |
| 16-24-309-016-0000 | 3023 W CULLERTON ST | Owned by City | _ | RT-4 | 24 SOUTH LAWNDALE | Unverified | |
| 16-24-304-012-0000 | 1925 S TROY ST | Owned by City | _ | RT-4 | 24 NORTH LAWNDALE | Verified | 11/14/1986 - |
| 16-24-303-011-0000 | 1929 S KEDZIE AVE | Owned by City | | B3-2 | 24 NORTH LAWNDALE | Unverified | 11/14/1500 |
| 16-24-304-024-0000 | 1914 S ALBANY AVE | Owned by City | - | RT-4 | 24 NORTH LAWNDALE | Verified | 11/18/2004 - |
| 16-23-315-012-0000 | 1835 S MILLARD AVE | Owned by City | - | RT-4 | 24 NORTH LAWNDALE | Unverified | 11/18/2004 - |
| | 1809 S RIDGEWAY AVE | | - | RT-4 | 24 NORTH LAWNDALE | Unverified | |
| 16-23-313-003-0000 16-23-400-027-0000 | 1809 S CENTRAL PARK AVE | Owned by City | - | RT-4 | 24 NORTH LAWNDALE 24 NORTH LAWNDALE | Verified | |
| 16-23-400-027-0000 | 1801 S HARDING AVE | Owned by City | - | RT-4 | 24 NORTH LAWNDALE 24 NORTH LAWNDALE | Unverified | 7/21/1980 - |
| | | Owned by City | - | | | | - |
| 16-23-406-031-0000 | 3250 W OGDEN AVE | Owned by City | - | C1-2 | 24 NORTH LAWNDALE | Unverified | - |
| 16-24-300-002-0000 | 1609 S KEDZIE AVE | Owned by City | - | B1-1 | 24 NORTH LAWNDALE | Unverified | - |
| 16-23-227-040-0000 | 1550 S SPAULDING AVE | Owned by City | - | RT-4 | 24 NORTH LAWNDALE | Unverified | - |
| 16-23-228-020-0000 | 1551 S SPAULDING AVE | Owned by City | - | RT-4 | 24 NORTH LAWNDALE | Unverified | - |
| 16-15-425-001-0000 | 1137 S KOSTNER AVE | Owned by City | - | PD 1352 | 24 NORTH LAWNDALE | Unverified | - |
| 16-23-125-005-0000 | 1515 S AVERS AVE | Owned by City | - | RT-4 | 24 NORTH LAWNDALE | Unverified | - |
| 16-24-104-015-0000 | 3138 W 15TH ST | Owned by City | - | RM-5 | 24 NORTH LAWNDALE | Unverified | - |
| 16-23-301-020-0000 | 1649 S HARDING AVE | Owned by City | - | RT-4 | 24 NORTH LAWNDALE | Unverified | - |
| 16-23-224-038-0000 | 1548 S TRUMBULL AVE | Owned by City | - | RT-4 | 24 NORTH LAWNDALE | Unverified | - |
| 16-23-115-011-0000 | 1421 S HARDING AVE | Owned by City | - | RT-4 | 24 NORTH LAWNDALE | Unverified | - |
| 16-23-305-010-0000 | 1627 S RIDGEWAY AVE | Owned by City | - | RT-4 | 24 NORTH LAWNDALE | Unverified | - |
| 16-23-120-008-0000 16-23-121-027-0000 | 3635 W DOUGLAS BLVD 1434 S CENTRAL PARK AVE | Owned by City | - | RT-4 RT-4 | 24 NORTH LAWNDALE 24 NORTH LAWNDALE | Unverified Unverified | - |
| | | Owned by City | - | RT-4 | 24 NORTH LAWNDALE | Unverified | |
| 16-23-214-021-0000 | 1426 S DRAKE AVE | Owned by City | - | B3-3 | | | - |
| 16-24-102-005-0000 | 1311 S KEDZIE AVE | Owned by City | - | RT-4 | 24 NORTH LAWNDALE | Unverified Unverified | - |
| 16-23-217-006-0000 | 1425 S TRUMBULL AVE 4652 W FLOURNOY ST | Owned by City | - | M1-2 | 24 NORTH LAWNDALE | Verified | 8/11/1992 - |
| 16-15-301-020-0000 | | Owned by City | - | | 24 AUSTIN | Partially Verified | 8/11/1992 - |
| 16-23-227-009-0000 | 1525 S CHRISTIANA AVE | Owned by City | - | RT-4 | 24 NORTH LAWNDALE | , | - |
| 16-23-227-003-0000 | 1509 S CHRISTIANA AVE | Owned by City | - | RT-4 | 24 NORTH LAWNDALE | Partially Verified | - |
| 16-23-227-002-0000 | 1507 S CHRISTIANA AVE 1444 S SAWYER AVE | Owned by City | - | RT-4 | 24 NORTH LAWNDALE 24 NORTH LAWNDALE | Partially Verified | - |
| 16-23-220-027-0000 | | Owned by City | - | RT-4 | | Partially Verified | - |
| 16-23-221-009-0000 16-23-211-028-0000 | 1421 S SAWYER AVE 3314 W DOUGLAS BLVD | Owned by City | - | RT-4 RT-4 | 24 NORTH LAWNDALE 24 NORTH LAWNDALE | Partially Verified Partially Verified | - |
| 16-23-211-028-0000 16-24-102-009-0000 | 1321 S KEDZIE AVE | Owned by City Owned by City | - | R1-4 B3-3 | 24 NORTH LAWNDALE 24 NORTH LAWNDALE | Partially Verified | - |
| 16-24-102-009-0000 16-22-221-009-0000 | 1321 S KEDZIE AVE 1419 S KARLOV AVE | Owned by City Owned by City | - | B3-3 RT-4 | 24 NORTH LAWNDALE 24 NORTH LAWNDALE | Partially Verified Partially Verified | 10/26/1970 - |
| 16-22-221-009-0000 | 1925 S HARDING AVE | Owned by City Owned by City | - | RT-4 | 24 NORTH LAWNDALE 24 NORTH LAWNDALE | Partially Verified | 10/20/19/0 - |
| 16-23-426-008-0000 | 2119 S CHRISTIANA AVE | Owned by City | - | RT-4 | 24 SOUTH LAWNDALE | Partially Verified | - |
| 16-23-419-021-0000 | 1906 S CHRISTIANA AVE | Owned by City | - | RT-4 | 24 NORTH LAWNDALE | Partially Verified | |
| 16-23-408-044-0000 | 3506 W OGDEN AVE | Owned by City | _ | C1-2 | 24 NORTH LAWNDALE | Partially Verified | - |
| 16-23-309-008-0000 | 1819 S HARDING AVE | Owned by City | - | RT-4 | 24 NORTH LAWNDALE | Partially Verified | |
| 16-23-308-021-0000 | 1802 S HARDING AVE | Owned by City | - | RT-4 | 24 NORTH LAWNDALE | Partially Verified | |
| 16-23-404-027-0000 | 1801 S HOMAN AVE | | - | RT-4 | 24 NORTH LAWNDALE | Partially Verified | |
| 16-23-404-027-0000 | 3319 W LEXINGTON ST | Owned by City Owned by City | _ | RT-4 | 24 EAST GARFIELD PARK | Partially Verified | 11/8/1973 - |
| 16-14-410-017-0000 | 3350 W POLK ST | | | PD 535 | 24 EAST GARFIELD PARK | Verified | 8/20/2009 - |
| 16-22-213-012-0000 | 1328 S KARLOV AVE | Owned by City Owned by City | _ | RT-4 | 24 NORTH LAWNDALE | Unverified | 0/20/2009 - |
| 16-22-213-012-0000 | 3840 W ROOSEVELT RD | Owned by City | - | C1-2 | 24 NORTH LAWNDALE | Unverified | |
| 16-14-328-051-0000 | 3636 W ROOSEVELT RD | Owned by City | _ | C1-2 C1-2 | 24 NORTH LAWNDALE 24 NORTH LAWNDALE | Unverified | - |
| 16-23-213-015-0000 | 1312 S KEDZIE AVE | Owned by City | _ | B3-3 | 24 NORTH LAWNDALE 24 NORTH LAWNDALE | Unverified | - |
| 16-22-109-030-0000 | 1416 S KENNETH AVE | Owned by City | _ | RT-4 | 24 NORTH LAWNDALE | Unverified | - |
| 16-22-110-030-0000 | 1400 S KOSTNER AVE | Owned by City | - | RT-4 | 24 NORTH LAWNDALE | Unverified | - |
| 16-22-110-022-0000 | 1440 S KOSTNER AVE | Owned by City | - | RT-4 | 24 NORTH LAWNDALE | Unverified | - |
| 16-22-208-017-0000 | 1343 S KOSTNER AVE | Owned by City Owned by City | - | RT-4 | 24 NORTH LAWNDALE 24 NORTH LAWNDALE | Unverified | - |
| 16-22-208-017-0000 | 4624 W VAN BUREN ST | Owned by City | - | M1-2 | 24 AUSTIN | Unverified | - |
| 16-14-401-042-0000 | 610 S HOMAN AVE | Owned by City Owned by City | - | M1-3 | 24 EAST GARFIELD PARK | Unverified | - |
| 16-22-229-033-0000 | 1540 S KOMENSKY AVE | Owned by City | _ | RT-4 | 24 NORTH LAWNDALE | Unverified | - |
| 16-22-400-014-0000 | 4319 W 16TH ST | Owned by City | _ | C1-2 | 24 NORTH LAWNDALE | Unverified | - |
| 16-22-400-014-0000 | 4313 W 16TH ST | Owned by City | _ | C1-2 C1-2 | 24 NORTH LAWNDALE | Unverified | - |
| 16-22-117-031-0000 | 1538 S KOSTNER AVE | Owned by City | - | RT-4 | 24 NORTH LAWNDALE | Unverified | - |
| 16-22-117-031-0000 | 4408 W 16TH ST | Owned by City | _ | B3-1 | 24 NORTH LAWNDALE | Unverified | - |
| 16-22-117-040-0000 | 4732 W FIFTH AVE | Owned by City | _ | M1-2 | 24 AUSTIN | Unverified | - |
| 16-15-312-029-0000 | 4732 W FIFTH AVE 4728 W FIFTH AVE | Owned by City | _ | M1-2 | 24 AUSTIN 24 AUSTIN | Unverified | - |
| 16-13-304-011-0000 | 3135 W FLOURNOY ST | Owned by City | - | RT-4 | 24 EAST GARFIELD PARK | Unverified | - |
| | | ,, | | | | | |

| 16-14-323-013-0000 16-14-410-036-0000 | | Occurred by Chris | RT-4 | 24 NORTH LAWNER ALE | Unverified | |
|--------------------------------------------------------------------------------------------------------------------------------------------------------------------------------------------------------------------------------------------------------------------------------------------------------------------------------------------------------------------------------------------------------------------------------------------------------------------------------------------------------------------------------------------------------------------------------------------------------------------------------------------------------------------------------------------------------------------------------------------------------------------------------------------------------------------------------------------------------------------------------------------------------------------------------------------------------------------------------------------------------------------------------------------------------------------------------------------------------------------------------------------------------------------------------------------------------------------------------------------------------------------------------------------------------------------------------------------------------------------------------------------------------------------------------------------------------------------------------------------------------------------------------------------------------------------------------------------------------------------------------------------------------------------------------------------------------------------------------------------------------------------------|--------------------------------------------------------------------------------------------------------------------------------------------------------------------------------------------------------------------------------------------------------------------------------------------------------------------------------------------------------------------------------------------------------------------------------------------------------------------------------------------------------------------------------------------------------------------------------------------------------------------------------------------------------------------------------------------------------------------------------------------------------------------------------------------------------------------------------------------------------------------------------------------------------------------------------------------------------------------------------------------------------------------------------------------------------------------------------------------------------------------------------------------------------------------------------------------------------------------------------------------------------------------------------------------------------------------------------------------------------------------------------------------------------------------------------------------------------------------------------------------------------------------------------------------------------------------------------------------------------------------------------------------------------------------------------------------------------------------------------------------------------------------------------------------------|---------------------------------------------------------------------------------------------------------------------------------------------------------------------------------------------------------------------------------------------------------------------------------------------------------------------------------------------------------------------------------------------------------------------------------------------------------------------------------------------------------------------------------------------------------------------------------------------------------------------------------------------------------------------------------------------------------------------------------------------------------------------------------------------------------------------------------------------------------------------------------------------------------------------------------------------------------------------------------------------------------------------------------------------------------------------------------------------------------------------------------------------------------------------------------------------------------------------------------------|----------------------------------------------------------------------------------------------------------------------------------------------------------------------------------------------------|--------------------------------------------------------------------------------------------------------------------------------------------------------------------------------------------------------------------------------------------------------------------------------------------------------------------------------------------------------------------------------------------------------------------------------------------------------------------------------------------------------------------------------------------------------------------------------------------------------------------------------------------------------------------------------------------------------------------------------------------------------------------------------------------------------------------------------------------------------------------------------------------------------------------------------------------------------------------------------------------------------------------------------------------------------------------------------------------------------------------------------------------------------------------------------------------------------------------------------------------------------------------------------------------------------------------------------------------------------------------------------------------------------------------------------------------------------------------------------------------------------------------------------------------------------------------------------------------------------------------------------------------------------------------------------------------------------------------------------------------------------------------------------------------------------------------------------------------------------------------------------------------------------------------------------------------------------------------------------------------------------------------------------------------------------------------------------------------------------------------------------|-------------------------------------------------------------------------------------------------------------------------------------------------------------------------------------------------------------------------------------------------------------------------------------------------------------------------------------------------------------------------------------------------------------------------------------------------------------------------------------------------------------------------------------------------------------------------------------------------------------------------------------------------------------------------------------------------------------------------------------------------------------------------------------------------------------------------------------------------------------|--------------------------------------------------------------------------------|
| | 3941 W FILLMORE ST 3356 W POLK ST | Owned by City - | | 24 NORTH LAWNDALE 24 EAST GARFIELD PARK | Verified | 8/20/2009 - |
| 46 45 400 047 0000 | | Owned by City - | PD 535 | | | |
| 16-15-409-017-0000 | 814 S KEELER AVE | Owned by City - | RS-3 | 24 WEST GARFIELD PARK | Verified | 1/20/1982 - |
| 16-24-106-012-0000 | 3145 W 15TH PL | Owned by City - | RM-5 | 24 NORTH LAWNDALE | Unverified | - |
| 16-24-105-037-0000 | 1520 S ALBANY AVE | Owned by City - | RM-5 | 24 NORTH LAWNDALE | Unverified | = = |
| 16-22-220-036-0000 | 1458 S KARLOV AVE | Owned by City - | RT-4 | 24 NORTH LAWNDALE | Unverified | - |
| 16-22-224-008-0000 | 1523 S KOLIN AVE | Owned by City - | RT-4 | 24 NORTH LAWNDALE | Unverified | |
| 16-22-224-013-0000 | 1535 S KOLIN AVE | Owned by City - | RT-4 | 24 NORTH LAWNDALE | Unverified | - |
| 16-22-224-022-0000 | 1512 S KILDARE AVE | Owned by City - | RT-4 | 24 NORTH LAWNDALE | Unverified | - |
| 16-22-225-034-0000 | 4234 W 16TH ST | Owned by City - | C1-2 | 24 NORTH LAWNDALE | Unverified | |
| | | | RT-4 | 24 NORTH LAWNDALE | Unverified | |
| 16-22-226-010-0000 | 1527 S TRIPP AVE | Owned by City - | | | | - |
| 16-22-228-039-0000 | 4106 W 16TH ST | Owned by City - | B3-2 | 24 NORTH LAWNDALE | Unverified | - |
| 16-14-426-011-0000 | 3527 W GRENSHAW ST | Owned by City - | RT-4 | 24 NORTH LAWNDALE | Unverified | - |
| 16-14-426-028-0000 | 3524 W ROOSEVELT RD | Owned by City - | PD 793 | 24 NORTH LAWNDALE | Unverified | = = |
| 16-15-427-033-0000 | 4122 W ROOSEVELT RD | Owned by City - | C1-2 | 24 NORTH LAWNDALE | Unverified | - |
| 16-15-427-037-0000 | 4112 W ROOSEVELT RD | Owned by City - | C1-2 | 24 NORTH LAWNDALE | Unverified | |
| 16-23-127-017-0000 | 1545 S RIDGEWAY AVE | Owned by City - | RT-4 | 24 NORTH LAWNDALE | Unverified | - |
| 16-23-314-025-0000 | 1901 S LAWNDALE AVE | Owned by City - | RT-4 | 24 NORTH LAWNDALE | Unverified | _ |
| 16-23-128-008-0000 | 1523 S LAWNDALE AVE | Owned by City - | RT-4 | 24 NORTH LAWNDALE | Unverified | |
| 16-23-128-031-0000 | 1542 S MILLARD AVE | Owned by City - | RT-4 | 24 NORTH LAWNDALE | Unverified | |
| | | | | | | |
| 16-23-425-017-0000 | 2143 S HOMAN AVE | Owned by City - | RT-4 | 24 SOUTH LAWNDALE | Unverified | |
| 16-23-426-013-0000 | 2131 S CHRISTIANA AVE | Owned by City - | RT-4 | 24 SOUTH LAWNDALE | Verified | 10/1/1975 - |
| 16-23-317-004-0000 | 2109 S PULASKI RD | Owned by City - | B3-2 | 24 NORTH LAWNDALE | Unverified | - |
| 16-24-304-034-0000 | 2016 S ALBANY AVE | Owned by City - | C1-2 | 24 NORTH LAWNDALE | Unverified | - |
| 16-24-304-021-0000 | 1904 S ALBANY AVE | Owned by City - | RT-4 | 24 NORTH LAWNDALE | Verified | 2/3/1998 - |
| 16-23-310-019-0000 | 1859 S SPRINGFIELD AVE | Owned by City - | RT-4 | 24 NORTH LAWNDALE | Verified | 4/27/1976 - |
| 16-24-305-002-0000 | 3057 W 19TH ST | Owned by City - | RM-5 | 24 SOUTH LAWNDALE | Unverified | _ |
| 16-23-311-021-0000 | 1853 S AVERS AVE | Owned by City - | RT-4 | 24 NORTH LAWNDALE | Unverified | - |
| 16-24-301-059-0000 | 3150 W 19TH ST | Owned by City - | B3-2 | 24 NORTH LAWNDALE | Unverified | |
| | | | C1-2 | | Unverified | |
| 16-23-308-002-0000 | 1803 S PULASKI RD | Owned by City - | | 24 NORTH LAWNDALE | | - |
| 16-23-315-061-0000 | 1808 S CENTRAL PARK AVE | Owned by City - | RT-4 | 24 NORTH LAWNDALE | Unverified | - |
| 16-23-308-020-0000 | 1800 S HARDING AVE | Owned by City - | RT-4 | 24 NORTH LAWNDALE | Unverified | - |
| 16-15-425-013-0000 | 4328 W ROOSEVELT RD | Owned by City - | PD 1352 | 24 NORTH LAWNDALE | Unverified | - |
| 16-15-415-015-0000 | 1127 S KOSTNER AVE | Owned by City - | PD 1352 | 24 NORTH LAWNDALE | Unverified | |
| 16-15-415-020-0000 | 4346 W GRENSHAW ST | Owned by City - | PD 1352 | 24 NORTH LAWNDALE | Unverified | - |
| 16-15-416-015-0000 | 4219 W ARTHINGTON ST | Owned by City - | M1-2 | 24 WEST GARFIELD PARK | Unverified | - |
| 16-24-104-013-0000 | 3144 W 15TH ST | Owned by City - | RM-5 | 24 NORTH LAWNDALE | Unverified | |
| | | | | | Unverified | |
| 16-23-400-061-0000 | 1644 S DRAKE AVE | Owned by City - | RT-4 | 24 NORTH LAWNDALE | | - |
| 16-23-117-006-0000 | 1419 S AVERS AVE | Owned by City - | RT-4 | 24 NORTH LAWNDALE | Unverified | - |
| 16-23-304-004-0000 | 1613 S HAMLIN AVE | Owned by City - | RT-4 | 24 NORTH LAWNDALE | Unverified | - |
| 16-24-301-004-0000 | 3153 W OGDEN AVE | Owned by City - | B3-2 | 24 NORTH LAWNDALE | Unverified | - |
| 16-23-402-032-0000 | 1630 S TRUMBULL AVE | Owned by City - | RT-4 | 24 NORTH LAWNDALE | Unverified | - |
| 16-23-305-025-0000 | 1612 S LAWNDALE AVE | Owned by City - | RT-4 | 24 NORTH LAWNDALE | Unverified | - |
| 16-23-226-004-0000 | 1311 S HOMAN AVE | Owned by City - | RT-4 | 24 NORTH LAWNDALE | Partially Verified | |
| 16-23-227-001-0000 | 1503 S CHRISTIANA AVE | Owned by City - | RT-4 | 24 NORTH LAWNDALE | Partially Verified | |
| | | | | | | - |
| 16-23-221-019-0000 | 1447 S SAWYER AVE | Owned by City - | RT-4 | 24 NORTH LAWNDALE | Partially Verified | - |
| 16-23-221-016-0000 | 1435 S SAWYER AVE | Owned by City - | RT-4 | 24 NORTH LAWNDALE | Partially Verified | - |
| 16-23-219-002-0000 | 3319 W DOUGLAS BLVD | Owned by City - | RT-4 | 24 NORTH LAWNDALE | Partially Verified | - |
| 16-23-106-022-0000 | 1247 S MILLARD AVE | Owned by City - | RT-4 | 24 NORTH LAWNDALE | Partially Verified | - |
| 16-23-323-019-0000 | 3832 W CERMAK RD | Owned by City - | RT-4 | 24 NORTH LAWNDALE | Partially Verified | - |
| 16-24-305-001-0000 | 3059 W 19TH ST | Owned by City - | RM-5 | 24 SOUTH LAWNDALE | Verified | 10/23/1973 - |
| 16-23-411-008-0000 | 3356 W 19TH ST | Owned by City - | RT-4 | 24 NORTH LAWNDALE | Partially Verified | |
| 16-23-406-018-0000 | 1604 S SAWYER AVE | Owned by City - | B3-2 | 24 NORTH LAWNDALE | Partially Verified | |
| | | | D3-2 | | Partially verified | |
| | | | | | | |
| 16-23-208-018-0000 | 3544 W DOUGLAS BLVD | Owned by City - | RT-4 | 24 NORTH LAWNDALE | Verified | 12/8/2011 - |
| 16-23-208-018-0000 16-22-213-016-0000 | | | RT-4 RT-4 | | Verified Verified | 12/8/2011 - 5/28/1998 - |
| | 3544 W DOUGLAS BLVD | Owned by City - | | 24 NORTH LAWNDALE | | |
| 16-22-213-016-0000 | 3544 W DOUGLAS BLVD 1338 S KARLOV AVE | Owned by City - Owned by City - | RT-4 | 24 NORTH LAWNDALE 24 NORTH LAWNDALE | Verified | 5/28/1998 - |
| 16-22-213-016-0000 16-14-401-033-0000 16-23-104-020-0000 | 3544 W DOUGLAS BLVD 1338 S KARLOV AVE 3412 W FLOURNOY ST | Owned by City - Owned by City - Owned by City - Owned by City - | RT-4 RT-4 | 24 NORTH LAWNDALE 24 NORTH LAWNDALE 24 EAST GARFIELD PARK 24 NORTH LAWNDALE | Verified Verified Verified | 5/28/1998 - 11/14/1989 - 11/21/2001 - |
| 16-22-213-016-0000 16-14-401-033-0000 16-23-104-020-0000 16-23-306-004-0000 | 3544 W DOUGLAS BLVD 1338 S KARLOV AVE 3412 W FLOURNOY ST 1216 S LAWNDALE AVE 1611 S LAWNDALE AVE | Owned by City - | RT-4 RT-4 RT-4 RT-4 | 24 NORTH LAWNDALE 24 NORTH LAWNDALE 24 EAST GARFIELD PARK 24 NORTH LAWNDALE 24 NORTH LAWNDALE | Verified Verified Verified Verified | 5/28/1998 - 11/14/1989 - |
| 16-22-213-016-0000 16-14-401-033-0000 16-23-104-020-0000 16-23-306-004-0000 16-23-120-007-0000 | 3544 W DOUGLAS BLVD 1338 S KARLOV AVE 3412 W FLOURNOY ST 1216 S LAWNDALE AVE 1611 S LAWNDALE AVE 3637 W DOUGLAS BLVD | Owned by City - | RT-4 RT-4 RT-4 RT-4 RT-4 | 24 NORTH LAWNDALE 24 NORTH LAWNDALE 24 EAST GARFIELD PARK 24 NORTH LAWNDALE 24 NORTH LAWNDALE 24 NORTH LAWNDALE | Verified Verified Verified Verified Partially Verified | 5/28/1998 - 11/14/1989 - 11/21/2001 - 3/31/1977 - |
| 16-22-213-016-0000 16-14-401-033-0000 16-23-104-020-0000 16-23-306-004-0000 16-23-120-007-0000 16-23-100-030-0000 | 3544 W DOUGLAS BLVD 1338 S KARLOV AVE 3412 W FLOURNOY ST 1216 S LAWNDALE AVE 1611 S LAWNDALE AVE 3637 W DOUGLAS BLVD 1234 S HARDING AVE | Owned by City - | RT-4 RT-4 RT-4 RT-4 RT-4 | 24 NORTH LAWNDALE 24 NORTH LAWNDALE 24 EAST GARFIELD PARK 24 NORTH LAWNDALE | Verified Verified Verified Verified Partially Verified Verified | 5/28/1998 - 11/14/1989 - 11/21/2001 - 3/31/1977 - 9/22/2000 - |
| 16-22-213-016-0000 16-14-401-03-0000 16-23-104-020-0000 16-23-306-004-0000 16-23-120-007-0000 16-23-120-030-0000 16-22-227-006-0000 | 3544 W DOUGLAS BLVD 1338 S KARLOV AVE 3412 W FLOURNOY ST 1216 S LAWNDALE AVE 1611 S LAWNDALE AVE 3637 W DOUGLAS BLVD 1234 S HARDING AVE 1511 S KEELER AVE | Owned by City | RT-4 RT-4 RT-4 RT-4 RT-4 RT-4 | 24 NORTH LAWNDALE 24 NORTH LAWNDALE 24 EAST GAFFIELD PARK 24 NORTH LAWNDALE | Verified Verified Verified Verified Partially Verified Verified Partially Verified | 5/28/1998 - 11/14/1989 - 11/21/2001 - 3/31/1977 - |
| 16-22-213-016-0000 16-14-401-033-0000 16-23-104-020-0000 16-23-306-004-0000 16-23-120-007-0000 16-23-100-030-0000 16-22-227-006-0000 16-23-101-003-0000 | 3544 W DOUGLAS BLVD 1338 S KARLOV AVE 3412 W FLOURNOY ST 1216 S LAWNDALE AVE 1611 S LAWNDALE AVE 3637 W DOUGLAS BLVD 1234 S HARDING AVE 1511 S KEELER AVE 3921 W ROOSEVELT RD | Owned by City - | RT-4 RT-4 RT-4 RT-4 RT-4 RT-4 RT-4 B3-2 | 24 NORTH LAWNDALE 24 NORTH LAWNDALE 24 EAST GARFIELD PARK 24 NORTH LAWNDALE | Verified Verified Verified Verified Partially Verified Verified Partially Verified Uverified Unverified | 5/28/1998 - 11/14/1989 - 11/21/2001 - 3/31/1977 - 9/22/2000 - |
| 16-22-213-016-0000 16-14-401-033-0000 16-23-104-020-0000 16-23-306-004-0000 16-23-120-007-0000 16-23-100-030-0000 16-22-227-006-0000 16-22-101-003-0000 16-22-020-045-0000 | 3544 W DOUGLAS BLVD 1338 S KARLOV AVE 3412 W FLOURNOY ST 1216 S LAWNDALE AVE 1611 S LAWNDALE AVE 3637 W DOUGLAS BLVD 1234 S HARDING AVE 1511 S KEELER AVE 3921 W ROOSEVELT RD 4257 W ROOSEVELT RD | Owned by City | RT-4 RT-4 RT-4 RT-4 RT-4 RT-4 RT-4 B3-2 C1-2 | 24 NORTH LAWNDALE 24 NORTH LAWNDALE 24 EAST GARFIELD PARK 24 NORTH LAWNDALE | Verified Verified Verified Verified Partially Verified Verified Partially Verified Unverified Unverified | 5/28/1998 - 11/14/1989 - 11/21/2001 - 3/31/1977 - - 9/22/2000 - |
| 16-22-213-016-0000 16-14-401-033-0000 16-23-104-020-0000 16-23-306-004-0000 16-23-120-007-0000 16-23-100-030-0000 16-22-227-006-0000 16-23-101-003-0000 | 3544 W DOUGLAS BLVD 1338 S KARLOV AVE 3412 W FLOURNOY ST 1216 S LAWNDALE AVE 1611 S LAWNDALE AVE 3637 W DOUGLAS BLVD 1234 S HARDING AVE 1511 S KEELER AVE 3921 W ROOSEVELT RD | Owned by City - | RT-4 RT-4 RT-4 RT-4 RT-4 RT-4 RT-4 B3-2 | 24 NORTH LAWNDALE 24 NORTH LAWNDALE 24 EAST GARFIELD PARK 24 NORTH LAWNDALE | Verified Verified Verified Verified Partially Verified Verified Partially Verified Uverified Unverified | 5/28/1998 - 11/14/1989 - 11/21/2001 - 3/31/1977 - - 9/22/2000 - |
| 16-22-213-016-0000 16-14-401-033-0000 16-23-104-020-0000 16-23-306-004-0000 16-23-120-007-0000 16-23-100-030-0000 16-22-227-006-0000 16-22-101-003-0000 16-22-020-045-0000 | 3544 W DOUGLAS BLVD 1338 S KARLOV AVE 3412 W FLOURNOY ST 1216 S LAWNDALE AVE 1611 S LAWNDALE AVE 3637 W DOUGLAS BLVD 1234 S HARDING AVE 1511 S KEELER AVE 3921 W ROOSEVELT RD 4257 W ROOSEVELT RD | Owned by City | RT-4 RT-4 RT-4 RT-4 RT-4 RT-4 RT-4 B3-2 C1-2 | 24 NORTH LAWNDALE 24 NORTH LAWNDALE 24 EAST GARFIELD PARK 24 NORTH LAWNDALE | Verified Verified Verified Verified Partially Verified Verified Partially Verified Unverified Unverified | 5/28/1998 - 11/14/1989 - 11/21/2001 - 3/31/1977 - - 9/22/2000 - |
| 16-22-213-016-0000 16-14-401-033-0000 16-23-104-020-0000 16-23-306-004-0000 16-23-120-007-0000 16-23-120-0030-0000 16-22-227-006-0000 16-23-101-003-0000 16-22-045-0000 16-14-408-003-0000 | 3544 W DOUGLAS BLVD 1338 S KARLOV AVE 3412 W FLOURNOY ST 1216 S LAWNDALE AVE 1611 S LAWNDALE AVE 3637 W DOUGLAS BLVD 1234 S HARDING AVE 1511 S KEELER AVE 3921 W ROOSEVELT RD 4257 W ROOSEVELT RD 3551 W LEXINGTON ST | Owned by City | RT-4 RT-4 RT-4 RT-4 RT-4 RT-4 RT-4 B3-2 C1-2 RT-4 | 24 NORTH LAWNDALE 24 NORTH LAWNDALE 24 EAST GARFIELD PARK 24 NORTH LAWNDALE 24 RORTH LAWNDALE 24 EAST GARFIELD PARK | Verified Verified Verified Verified Partially Verified Verified Partially Verified Unverified Unverified Unverified | 5/28/1998 - 11/14/1989 - 11/21/2001 - 3/31/1977 - - 9/22/2000 - |
| 16-22-213-016-0000 16-14-401-033-0000 16-23-104-020-0000 16-23-306-004-0000 16-23-100-030-0000 16-22-100-030-0000 16-22-227-006-0000 16-22-101-003-0000 16-12-408-003-0000 16-15-413-000000 16-15-413-000000 | 3544 W DOUGLAS BLVD 1338 S KARLOV AVE 3412 W FLOURNOY ST 1216 S LAWNDALE AVE 1611 S LAWNDALE AVE 1637 W DOUGLAS BLVD 1234 S HARDING AVE 1511 S KEELER AVE 3921 W ROOSEVELT RD 3551 W LEXINGTON ST 720 S KARLOV AVE 733 S KARLOV AVE | Owned by City | RT-4 RT-4 RT-4 RT-4 RT-4 RT-4 RT-4 RT-4 | 24 NORTH LAWNDALE 24 NORTH LAWNDALE 24 RAST GARFIELD PARK 24 NORTH LAWNDALE 24 RORTH LAWNDALE 24 EAST GARFIELD PARK 24 WEST GARFIELD PARK 24 WEST GARFIELD PARK | Verified Verified Verified Verified Partially Verified Verified Partially Verified Unverified Unverified Unverified Unverified Unverified Unverified Unverified Unverified | 5/28/1998 - 11/14/1989 - 11/21/2001 - 3/31/1977 - - 9/22/2000 - |
| 16-22-213-016-0000 16-14-401-033-0000 16-23-104-020-0000 16-23-306-004-0000 16-23-120-007-0000 16-23-120-007-0000 16-23-101-003-0000 16-22-227-006-0000 16-14-408-003-0000 16-15-411-030-0000 16-15-411-030-0000 16-15-411-030-0000 16-15-411-030-0000 | 3544 W DOUGLAS BLVD 1338 S KARLOV AVE 3412 W FLOURNOY ST 1216 S LAWNDALE AVE 1611 S LAWNDALE AVE 16317 W DOUGLAS BLVD 1234 S HARDING AVE 1511 S KEELER AVE 3921 W ROOSEVELT RD 4257 W ROOSEVELT RD 3551 W LEXINGTON ST 720 S KARLOV AVE 1409 S KILBOURN AVE | Owned by City | RT-4 RT-4 RT-4 RT-4 RT-4 RT-4 RT-4 RT-4 | 24 NORTH LAWNDALE 24 NORTH LAWNDALE 24 PAST GARFIELD PARK 24 NORTH LAWNDALE 24 RORTH LAWNDALE 24 FAST GARFIELD PARK 24 WEST GARFIELD PARK 24 WEST GARFIELD PARK 24 WEST GARFIELD PARK 24 NORTH LAWNDALE | Verified Verified Verified Verified Partially Verified Partially Verified Unverified | 5/28/1998 - 11/14/1989 - 11/21/2001 - 3/31/1977 - - 9/22/2000 - |
| 16-22-213-016-0000 16-14-401-033-0000 16-23-104-020-0000 16-23-306-004-0000 16-23-120-007-0000 16-23-120-0000 16-22-27-006-0000 16-22-227-006-0000 16-22-202-045-0000 16-15-411-030-0000 16-15-413-006-0000 16-22-203-003-0000 16-22-203-003-0000 | 3544 W DOUGLAS BLVD 1338 S KARLOV AVE 3412 W FLOURNOY ST 1216 S LAWNDALE AVE 1611 S LAWNDALE AVE 1637 W DOUGLAS BLVD 1234 S HARDING AVE 1511 S KEELER AVE 3921 W ROOSEVELT RD 4257 W ROOSEVELT RD 3551 W LEXINGTON ST 720 S KARLOV AVE 733 S KARLOV AVE 1409 S KILBOURN AVE 1254 S KEELER AVE | Owned by City | RT-4 RT-4 RT-4 RT-4 RT-4 RT-4 RT-4 RT-4 | 24 NORTH LAWNDALE 24 NORTH LAWNDALE 24 FAST GARFIELD PARK 24 NORTH LAWNDALE 24 FAST GARFIELD PARK 24 WEST GARFIELD PARK 24 WEST GARFIELD PARK 24 NORTH LAWNDALE 24 NORTH LAWNDALE 24 NORTH LAWNDALE | Verified Verified Verified Verified Verified Partially Verified Partially Verified Unverified | 5/28/1998 - 11/14/1989 - 11/21/2001 - 3/31/1977 - - 9/22/2000 - |
| 16-22-213-016-0000 16-14-401-033-0000 16-23-104-020-0000 16-23-306-004-0000 16-23-120-007-0000 16-23-100-030-0000 16-22-101-003-00000 16-22-101-003-00000 16-15-411-030-00000 16-15-411-030-00000 16-15-411-030-00000 16-15-413-006-00000 16-22-109-003-00000 16-22-109-003-00000 16-22-203-040-00000 16-22-203-040-000000 | 3544 W DOUGLAS BLVD 1338 S KARLOV AVE 3412 W FLOURNOY ST 1216 S LAWNDALE AVE 1611 S LAWNDALE AVE 1637 W DOUGLAS BLVD 1234 S HARDING AVE 1511 S KEELER AVE 3921 W ROOSEVELT RD 3551 W LEXINGTON ST 720 S KARLOV AVE 733 S KARLOV AVE 1409 S KILBOURN AVE 1254 S KEELER AVE | Owned by City | RT-4 RT-4 RT-4 RT-4 RT-4 RT-4 RT-4 B3-2 C1-2 RT-4 RS-3 RS-3 RT-4 RT-4 | 24 NORTH LAWNDALE 24 NORTH LAWNDALE 24 RAST GARFIELD PARK 24 NORTH LAWNDALE 24 RORTH LAWNDALE 24 EAST GARFIELD PARK 24 WEST GARFIELD PARK 24 WEST GARFIELD PARK 24 NORTH LAWNDALE 24 NORTH LAWNDALE 24 NORTH LAWNDALE 24 NORTH LAWNDALE | Verified Verified Verified Verified Verified Partially Verified Verified Partially Verified Unverified | 5/28/1988 - 11/14/1989 - 11/21/2001 - 3/31/1977 9/22/2000 - 11/9/1989 |
| 16-22-213-016-0000 16-14-401-033-0000 16-23-104-020-0000 16-23-306-004-0000 16-23-120-007-0000 16-23-120-007-0000 16-23-101-003-0000 16-22-227-006-0000 16-14-408-003-0000 16-15-411-030-0000 16-15-411-030-0000 16-12-203-0000 16-22-203-00000 16-22-109-003-0000 16-22-109-003-0000 16-22-109-003-0000 16-22-109-003-0000 16-22-109-003-0000 16-22-109-003-0000 16-22-109-003-0000 16-22-109-003-0000 16-22-109-003-0000 | 3544 W DOUGLAS BLVD 1338 S KARLOV AVE 3412 W FLOURNOY ST 1216 S LAWNDALE AVE 1611 S LAWNDALE AVE 1611 S LAWNDALE AVE 1637 W DOUGLAS BLVD 1234 S HARDING AVE 1511 S KEELER AVE 3921 W ROOSEVELT RD 4257 W ROOSEVELT RD 3551 W LEXINGTON ST 720 S KARLOV AVE 1409 S KILBOURN AVE 1254 S KEELER AVE 1295 K RAILOV AVE 1219 S KARLOV AVE 1219 S KARLOV AVE | Owned by City | RT-4 RT-4 RT-4 RT-4 RT-4 RT-4 RT-4 B3-2 C1-2 RT-4 RS-3 RS-3 RT-4 RT-4 RT-4 RT-4 RT-4 RT-4 | 24 NORTH LAWNDALE 24 NORTH LAWNDALE 24 RAST GARFIELD PARK 24 NORTH LAWNDALE 24 EAST GARFIELD PARK 24 WEST GARFIELD PARK 24 WEST GARFIELD PARK 24 NORTH LAWNDALE | Verified Verified Verified Verified Verified Partially Verified Unverified Verified Verified | 5/28/1998 - 11/14/1989 - 11/21/2001 - 3/31/1977 - - 9/22/2000 - |
| 16-22-213-016-0000 16-14-401-03-0000 16-23-306-004-0000 16-23-306-004-0000 16-23-120-007-0000 16-23-120-007-0000 16-23-101-003-0000 16-22-227-006-0000 16-13-411-030-0000 16-15-411-030-0000 16-15-411-030-0000 16-15-411-030-0000 16-22-203-040-0000 16-22-203-040-0000 16-22-203-040-0000 16-22-101-11-00000 16-23-00000000000000000000000000000000000 | 3544 W DOUGLAS BLVD 1338 S KARLOV AVE 3412 W FLOURNOY ST 1216 S LAWNDALE AVE 1611 S LAWNDALE AVE 1611 S LAWNDALE AVE 1611 S LAWNDALE AVE 1637 W DOUGLAS BLVD 1234 S HARDING AVE 1511 S KEELER AVE 3921 W ROOSEVELT RD 4257 W ROOSEVELT RD 3551 W LEXINGTON ST 720 S KARLOV AVE 733 S KARLOV AVE 1249 S KILBOURN AVE 1254 S KEELER AVE 1219 S KARLOV AVE 1217 S TROY ST 4709 W HARRISON ST | Owned by City | RT-4 RT-4 RT-4 RT-4 RT-4 RT-4 B3-2 C1-2 RT-4 RS-3 RS-3 RS-3 RT-4 RT-4 RT-4 RM-5 M1-2 | 24 NORTH LAWNDALE 24 NORTH LAWNDALE 24 FAST GARFIELD PARK 24 NORTH LAWNDALE 24 FAST GARFIELD PARK 24 WEST GARFIELD PARK 24 WEST GARFIELD PARK 24 WEST GARFIELD PARK 24 NORTH LAWNDALE | Verified Verified Verified Verified Verified Partially Verified Partially Verified Unverified | 5/28/1988 - 11/14/1989 - 11/21/2001 - 3/31/1977 9/22/2000 - 11/9/1989 |
| 16-22-213-016-0000 16-14-401-033-0000 16-23-104-020-0000 16-23-306-004-0000 16-23-120-007-0000 16-23-120-007-0000 16-23-101-003-0000 16-22-227-006-0000 16-14-408-003-0000 16-15-411-030-0000 16-15-411-030-0000 16-12-203-0000 16-22-203-00000 16-22-109-003-0000 16-22-109-003-0000 16-22-109-003-0000 16-22-109-003-0000 16-22-109-003-0000 16-22-109-003-0000 16-22-109-003-0000 16-22-109-003-0000 16-22-109-003-0000 | 3544 W DOUGLAS BLVD 1338 S KARLOV AVE 3412 W FLOURNOY ST 1216 S LAWNDALE AVE 1611 S LAWNDALE AVE 1611 S LAWNDALE AVE 1637 W DOUGLAS BLVD 1234 S HARDING AVE 1511 S KEELER AVE 3921 W ROOSEVELT RD 4257 W ROOSEVELT RD 3551 W LEXINGTON ST 720 S KARLOV AVE 1409 S KILBOURN AVE 1254 S KEELER AVE 1295 K RAILOV AVE 1219 S KARLOV AVE 1219 S KARLOV AVE | Owned by City | RT-4 RT-4 RT-4 RT-4 RT-4 RT-4 RT-4 B3-2 C1-2 RT-4 RS-3 RS-3 RT-4 RT-4 RT-4 RT-4 RT-4 RT-4 | 24 NORTH LAWNDALE 24 NORTH LAWNDALE 24 RAST GARFIELD PARK 24 NORTH LAWNDALE 24 EAST GARFIELD PARK 24 WEST GARFIELD PARK 24 WEST GARFIELD PARK 24 NORTH LAWNDALE | Verified Verified Verified Verified Verified Partially Verified Unverified Verified Verified | 5/28/1988 - 11/14/1989 - 11/21/2001 - 3/31/1977 9/22/2000 - 11/9/1989 |
| 16-22-213-016-0000 16-14-401-03-0000 16-23-306-004-0000 16-23-306-004-0000 16-23-120-007-0000 16-23-120-007-0000 16-23-101-003-0000 16-22-227-006-0000 16-13-411-030-0000 16-15-411-030-0000 16-15-411-030-0000 16-15-411-030-0000 16-22-203-040-0000 16-22-203-040-0000 16-22-203-040-0000 16-22-101-11-00000 16-23-00000000000000000000000000000000000 | 3544 W DOUGLAS BLVD 1338 S KARLOV AVE 3412 W FLOURNOY ST 1216 S LAWNDALE AVE 1611 S LAWNDALE AVE 1611 S LAWNDALE AVE 1611 S LAWNDALE AVE 1637 W DOUGLAS BLVD 1234 S HARDING AVE 1511 S KEELER AVE 3921 W ROOSEVELT RD 4257 W ROOSEVELT RD 3551 W LEXINGTON ST 720 S KARLOV AVE 733 S KARLOV AVE 1249 S KILBOURN AVE 1254 S KEELER AVE 1219 S KARLOV AVE 1217 S TROY ST 4709 W HARRISON ST | Owned by City | RT-4 RT-4 RT-4 RT-4 RT-4 RT-4 B3-2 C1-2 RT-4 RS-3 RS-3 RS-3 RT-4 RT-4 RT-4 RM-5 M1-2 | 24 NORTH LAWNDALE 24 NORTH LAWNDALE 24 RAST GARFIELD PARK 24 NORTH LAWNDALE 24 RAST GARFIELD PARK 24 WEST GARFIELD PARK 24 WEST GARFIELD PARK 24 NORTH LAWNDALE 24 AUSTIN 24 AUSTIN 24 AUSTIN 24 NORTH LAWNDALE | Verified Verified Verified Verified Verified Partially Verified Partially Verified Unverified | 5/28/1988 - 11/14/1989 - 11/21/2001 - 3/31/1977 9/22/2000 - 11/9/1989 |
| 16-22-213-016-0000 16-14-401-033-0000 16-23-104-020-0000 16-23-306-004-0000 16-23-120-007-0000 16-23-100-030-0000 16-22-101-003-00000 16-22-101-003-00000 16-15-411-030-00000 16-15-411-030-00000 16-15-411-030-00000 16-15-411-001-00000 16-22-109-003-00000 16-22-109-003-00000 16-22-109-003-00000 16-22-109-003-00000 16-22-109-003-00000 16-22-109-003-00000 16-21-300-00000000000000000000000000000000 | 3544 W DOUGLAS BLVD 1338 S KARLOV AVE 3412 W FLOURNOY ST 1216 S LAWNDALE AVE 1611 S LAWNDALE AVE 1611 S LAWNDALE AVE 1637 W DOUGLAS BLVD 1234 S HARDING AVE 1511 S KEELER AVE 3921 W ROOSEVELT RD 3551 W LEXINGTON ST 720 S KARLOV AVE 733 S KARLOV AVE 1409 S KILBOURN AVE 1254 S KEELER AVE 1219 S KARLOV AVE 1217 S TROY ST 4709 W HARRISON ST 4709 W HARRISON ST 4708 W FLOURNOY ST | Owned by City | RT-4 RT-4 RT-4 RT-4 RT-4 RT-4 RT-4 RT-4 | 24 NORTH LAWNDALE 24 NORTH LAWNDALE 24 RAST GARFIELD PARK 24 NORTH LAWNDALE 24 WEST GARFIELD PARK 24 WEST GARFIELD PARK 24 WEST GARFIELD PARK 24 NORTH LAWNDALE 24 AUSTIN 24 AUSTIN | Verified Verified Verified Verified Verified Partially Verified Partially Verified Unverified | 5/28/1988 - 11/14/1989 - 11/21/2001 - 3/31/1977 9/22/2000 - 11/9/1989 |
| 16-22-213-016-0000 16-14-401-033-0000 16-23-104-020-0000 16-23-306-004-0000 16-23-120-007-0000 16-23-120-007-0000 16-23-101-003-0000 16-22-227-006-0000 16-14-408-003-0000 16-15-411-030-0000 16-15-411-030-0000 16-12-203-0000 16-15-411-000000 16-15-15-13-006-0000 16-22-109-003-0000 16-22-109-003-0000 16-23-006-007-0000 16-23-006-007-0000 16-24-101-011-0000 16-15-300-034-0000 16-15-300-034-0000 16-22-07-009-0000 | 3544 W DOUGLAS BLVD 1338 S KARLOV AVE 3412 W FLOURNOY ST 1216 S LAWNDALE AVE 1611 S LAWNDALE AVE 1637 W DOUGLAS BLVD 1234 S HARDING AVE 1511 S KEELER AVE 3921 W ROOSEVELT RD 4257 W ROOSEVELT RD 4257 W ROOSEVELT RD 5515 W EKINGTON ST 720 S KARLOV AVE 733 S KARLOV AVE 1249 S KIRBOURN AVE 1254 S KEELER AVE 1219 S KARLOV AVE 1219 S KARLOV AVE 1217 S TROY ST 4709 W HARRISON ST 4708 W HARRISON ST 4708 W FLOURNOY ST 1604 S PULASKI RD | Owned by City | RT-4 RT-4 RT-4 RT-4 RT-4 RT-4 B3-2 C1-2 RT-4 RS-3 RS-3 RT-4 RT-4 RT-4 RT-4 RT-4 RT-4 RT-5 M1-2 M1-2 B3-2 | 24 NORTH LAWNDALE 24 NORTH LAWNDALE 24 RAST GARFIELD PARK 24 NORTH LAWNDALE 24 RAST GARFIELD PARK 24 WEST GARFIELD PARK 24 WEST GARFIELD PARK 24 NORTH LAWNDALE 24 AUSTIN 24 AUSTIN 24 AUSTIN 24 NORTH LAWNDALE | Verified Verified Verified Verified Verified Partially Verified Partially Verified Unverified | 5/28/1988 - 11/14/1989 - 11/21/2001 - 3/31/1977 9/22/2000 - 11/9/1989 |
| 16-22-213-016-0000 16-14-401-033-0000 16-23-104-020-0000 16-23-306-004-0000 16-23-120-007-0000 16-23-120-007-0000 16-23-101-003-00000 16-23-101-003-00000 16-23-101-003-00000 16-13-411-030-00000 16-15-411-030-00000 16-15-411-0000000 16-22-109-003-00000 16-22-203-040-00000 16-22-203-040-00000 16-22-203-040-00000 16-22-203-040-00000 16-22-203-040-00000 16-23-300-031-000000 16-15-300-031-0000000000000000000000000000 | 3544 W DOUGLAS BLVD 1338 S KARLOV AVE 3412 W FLOURNOY ST 1216 S LAWNDALE AVE 1611 S LAWNDALE AVE 1611 S LAWNDALE AVE 1637 W DOUGLAS BLVD 1234 S HARDING AVE 1511 S KEELER AVE 3921 W ROOSEVELT RD 3551 W LEXINGTON ST 720 S KARLOV AVE 733 S KARLOV AVE 1409 S KILBOURN AVE 1245 S KEELER AVE 1219 S KARLOV AVE 1217 S TROY ST 4709 W HARRISON ST 4708 W FLOURNOY ST 1604 S PULASKI RD 3947 W ROOSEVELT RD 3853 W FLOURNOY ST | Owned by City | RT-4 RT-4 RT-4 RT-4 RT-4 RT-4 RT-4 RT-4 | 24 NORTH LAWNDALE 24 NORTH LAWNDALE 24 RAST GARFIELD PARK 24 NORTH LAWNDALE 24 WEST GARFIELD PARK 24 WEST GARFIELD PARK 24 WEST GARFIELD PARK 24 NORTH LAWNDALE 24 NORTH LAWNDALE 24 NORTH LAWNDALE 24 NORTH LAWNDALE 24 AUSTIN 24 AUSTIN 24 AUSTIN 24 NORTH LAWNDALE 24 WEST GARFIELD PARK | Verified Verified Verified Verified Verified Partially Verified Verified Partially Verified Unverified | 5/28/1988 - 11/14/1989 - 11/21/2001 - 3/31/1977 9/22/2000 - 11/9/1989 |
| 16-22-213-016-0000 16-14-401-033-0000 16-23-104-020-0000 16-23-306-004-0000 16-23-120-007-0000 16-23-120-007-0000 16-23-101-003-0000 16-22-227-006-0000 16-13-408-003-0000 16-15-411-030-0000 16-15-411-030-0000 16-15-411-030-0000 16-22-203-0000 16-22-203-0000 16-23-101-0000 16-23-101-0000 16-23-101-0000 16-23-100-00000 16-23-100-0000 16-23-100-0000 16-23-100-00000 16-23-100-00000 16-23-100-005-00000 16-23-100-005-00000 16-23-100-005-00000 16-23-100-005-00000 16-23-100-005-00000 16-23-100-005-00000 16-23-100-005-00000 | 3544 W DOUGLAS BLVD 1338 S KARLOV AVE 3412 W FLOURNOY ST 1216 S LAWNDALE AVE 1611 S LAWNDALE AVE 1637 W DOUGLAS BLVD 1234 S HARDING AVE 1511 S KEELER AVE 3921 W ROOSEVELT RD 4257 W ROOSEVELT RD 4257 W ROOSEVELT RD 4258 W ROOSEVELT RD 4258 W ROOSEVELT RD 4258 W ROOSEVELT RD 4259 W ROOSEVELT RD 4259 W ROOSEVELT RD 4251 W ROOSEVELT RD 4251 W ROOSEVELT RD 4252 S KARLOV AVE 1249 S KIRBOURN AVE 1254 S KEELER AVE 1219 S KARLOV AVE 1219 S KARLOV AVE 1219 S TROY ST 4709 W HARRISON ST 4708 W FLOURNOY ST 1604 S PULASKI RD 3947 W ROOSEVELT RD 3853 W FLOURNOY ST 1222 S AVERS AVE | Owned by City | RT-4 RT-4 RT-4 RT-4 RT-4 RT-4 B3-2 C1-2 RT-4 RS-3 RT-4 RT-4 RT-4 RT-4 RT-5 M1-2 B3-2 B3-2 RT-4 RT-4 | 24 NORTH LAWNDALE 24 NORTH LAWNDALE 24 RAST GARFIELD PARK 24 NORTH LAWNDALE 24 WEST GARFIELD PARK 24 WEST GARFIELD PARK 24 WEST GARFIELD PARK 24 NORTH LAWNDALE 24 WEST GARFIELD PARK 24 WEST GARFIELD PARK 24 WEST GARFIELD PARK 24 NORTH LAWNDALE | Verified Verified Verified Verified Verified Partially Verified Partially Verified Unverified | 5/28/1988 - 11/14/1989 - 11/21/2001 - 3/31/1977 9/22/2000 - 11/9/1989 |
| 16-22-213-016-0000 16-13-104-020-0000 16-23-306-004-0000 16-23-306-004-0000 16-23-120-007-0000 16-23-120-007-0000 16-22-227-006-0000 16-23-201-103-0000 16-13-413-006-0000 16-15-413-006-0000 16-15-413-006-0000 16-22-203-040-0000 16-22-203-040-0000 16-22-203-040-0000 16-22-206-007-0000 16-22-206-007-0000 16-15-300-030-0000 16-15-300-030-0000 16-15-300-030-0000 16-15-300-030-0000 16-15-300-030-0000 16-23-100-005-0000 16-23-100-005-0000 16-23-100-005-0000 16-23-100-005-0000 16-23-100-005-0000 16-23-100-005-0000 16-23-100-005-0000 16-23-100-005-0000 16-23-100-005-0000 16-23-100-005-0000 16-23-100-005-0000 16-23-100-005-0000 16-23-100-005-0000 16-23-100-005-0000 16-23-100-005-0000 16-23-100-005-0000 | 3544 W DOUGLAS BLVD 1338 S KARLOV AVE 3412 W FLOURNOY ST 1216 S LAWNDALE AVE 1611 S LAWNDALE AVE 1611 S LAWNDALE AVE 1613 S LOUGLAS BLVD 1234 S HARDING AVE 1511 S KEELER AVE 3921 W ROOSEVELT RD 3551 W LEXINGTON ST 720 S KARLOV AVE 1409 S KILBOURN AVE 1245 S KARLOV AVE 1217 S TROY ST 4709 W HARRISON ST 4709 W HARRISON ST 4709 W HARRISON ST 4709 W HARRISON ST 4708 W FLOURNOY ST 1604 S PULASKI RD 3853 W FLOURNOY ST 1222 S AVERS AVE 1224 S NOEPENDENCE BLVD | Owned by City | RT-4 RT-4 RT-4 RT-4 RT-4 RT-4 RT-4 RT-4 | 24 NORTH LAWNDALE 24 NORTH LAWNDALE 24 RAST GARFIELD PARK 24 NORTH LAWNDALE 24 PAST GARFIELD PARK 24 WEST GARFIELD PARK 24 WEST GARFIELD PARK 24 NORTH LAWNDALE | Verified Verified Verified Verified Verified Partially Verified Verified Partially Verified Unverified | 5/28/1988 - 11/14/1989 - 11/21/2001 - 3/31/1977 9/22/2000 - 11/9/1989 |
| 16-22-213-016-0000 16-14-401-033-0000 16-23-104-020-0000 16-23-306-004-0000 16-23-120-007-0000 16-23-120-007-0000 16-23-101-003-00000 16-23-101-003-00000 16-23-101-003-00000 16-13-411-030-0000 16-15-411-030-00000 16-15-411-030-00000 16-22-109-003-00000 16-22-109-003-00000 16-22-109-003-00000 16-22-203-040-00000 16-23-103-000000 16-23-103-00000000000000000000000000000000 | 3544 W DOUGLAS BLVD 1338 S KARLOV AVE 3412 W FLOURNOY ST 1216 S LAWNDALE AVE 1611 S LAWNDALE AVE 1611 S LAWNDALE AVE 1637 W DOUGLAS BLVD 1234 S HARDING AVE 1511 S KEELER AVE 3921 W ROOSEVELT RD 3551 W LEXINGTON ST 720 S KARLOV AVE 733 S KARLOV AVE 1409 S KILBOURN AVE 1245 S KEELER AVE 1219 S KARLOV AVE 1217 S TROY ST 4709 W HARRISON ST 4709 W HARRISON ST 4708 W FLOURNOY ST 1604 S PULASKI RD 3947 W ROOSEVELT RD 3853 W FLOURNOY ST 1222 S AVERS AVE 1245 S INDEOSEVELT RD 3853 W FLOURNOY ST 1222 S AVERS AVE | Owned by City | RT-4 RT-4 RT-4 RT-4 RT-4 RT-4 RT-4 RT-4 | 24 NORTH LAWNDALE 24 NORTH LAWNDALE 24 RAST GARFIELD PARK 24 NORTH LAWNDALE 24 WEST GARFIELD PARK 24 WEST GARFIELD PARK 24 WEST GARFIELD PARK 24 NORTH LAWNDALE 24 NORTH LAWNDALE 24 NORTH LAWNDALE 24 NORTH LAWNDALE 24 AUSTIN 24 AUSTIN 24 AUSTIN 24 NORTH LAWNDALE 24 WEST GARFIELD PARK 24 NORTH LAWNDALE 24 NORTH LAWNDALE 24 NORTH LAWNDALE 24 WEST GARFIELD PARK 24 NORTH LAWNDALE 24 WEST GARFIELD PARK 24 NORTH LAWNDALE | Verified Verified Verified Verified Verified Verified Partially Verified Unverified | 5/28/1988 - 11/14/1989 - 11/21/2001 - 3/31/1977 9/22/2000 - 11/9/1989 |
| 16-22-213-016-0000 16-14-401-033-0000 16-23-104-020-0000 16-23-306-004-0000 16-23-306-004-0000 16-23-120-007-0000 16-23-101-003-0000 16-22-227-006-0000 16-14-408-003-0000 16-15-411-030-0000 16-15-411-030-0000 16-15-411-030-0000 16-22-109-003-0000 16-22-109-003-0000 16-22-109-003-0000 16-23-103-00000 16-23-103-00000 16-23-103-00000 16-23-103-00000 16-23-103-000000 16-23-103-00000000000000000000000000000000 | 3544 W DOUGLAS BLVD 1338 S KARLOV AVE 3412 W FLOURNOY ST 1216 S LAWNDALE AVE 1611 S LAWNDALE AVE 1637 W DOUGLAS BLVD 1234 S HARDING AVE 1511 S KEELER AVE 3921 W ROOSEVELT RD 4257 W ROOSEVELT RD 4257 W ROOSEVELT RD 4257 W ROOSEVELT RD 4258 W ROOSEVELT RD 4258 W ROOSEVELT RD 4258 W ROOSEVELT RD 4258 W ROOSEVELT RD 4251 W ROOSEVELT RD 4251 W ROOSEVELT RD 4258 KARLOV AVE 1235 S KARLOV AVE 1254 S KEELER AVE 1219 S KARLOV AVE 1219 S KARLOV AVE 1219 S KARLOV ST 4709 W HARRISON ST 4708 W FLOURNOY ST 14708 W FLOURNOY ST 14708 W FLOURNOY ST 14708 W FLOURNOY ST 1222 S AVERS AVE 1245 S INDEPENDENCE BLVD 2111 S PULASKI RD 1847 S HARDING AVE | Owned by City | RT-4 RT-4 RT-4 RT-4 RT-4 RT-4 B3-2 CT-2 RT-4 RS-3 RT-4 RT-4 RT-5 M1-2 B3-2 B3-2 RT-4 RT-4 RT-4 RT-5 M1-2 RT-4 RT-4 RT-5 RT-4 RT-6 RT-7 RT-7 RT-7 RT-1 RT-1 RT-1 RT-1 RT-1 RT-1 RT-1 RT-1 | 24 NORTH LAWNDALE 24 NORTH LAWNDALE 24 RAST GARFIELD PARK 24 NORTH LAWNDALE | Verified Verified Verified Verified Verified Partially Verified Partially Verified Unverified Verified Unverified | 5/28/1988 - 11/14/1989 - 11/21/2001 - 3/31/1977 9/22/2000 - 11/9/1989 |
| 16-22-213-016-0000 16-14-401-033-0000 16-23-104-020-0000 16-23-306-004-0000 16-23-120-007-0000 16-23-120-007-0000 16-23-101-003-00000 16-23-101-003-00000 16-23-101-003-00000 16-13-411-030-0000 16-15-411-030-00000 16-15-411-030-00000 16-22-109-003-00000 16-22-109-003-00000 16-22-109-003-00000 16-22-203-040-00000 16-23-103-000000 16-23-103-00000000000000000000000000000000 | 3544 W DOUGLAS BLVD 1338 S KARLOV AVE 3412 W FLOURNOY ST 1216 S LAWNDALE AVE 1611 S LAWNDALE AVE 1611 S LAWNDALE AVE 1637 W DOUGLAS BLVD 1234 S HARDING AVE 1511 S KEELER AVE 3921 W ROOSEVELT RD 3551 W LEXINGTON ST 720 S KARLOV AVE 733 S KARLOV AVE 1409 S KILBOURN AVE 1245 S KEELER AVE 1219 S KARLOV AVE 1217 S TROY ST 4709 W HARRISON ST 4709 W HARRISON ST 4708 W FLOURNOY ST 1604 S PULASKI RD 3947 W ROOSEVELT RD 3853 W FLOURNOY ST 1222 S AVERS AVE 1245 S INDEOSEVELT RD 3853 W FLOURNOY ST 1222 S AVERS AVE | Owned by City | RT-4 RT-4 RT-4 RT-4 RT-4 RT-4 RT-4 RT-4 | 24 NORTH LAWNDALE 24 NORTH LAWNDALE 24 RAST GARFIELD PARK 24 NORTH LAWNDALE 24 WEST GARFIELD PARK 24 WEST GARFIELD PARK 24 WEST GARFIELD PARK 24 NORTH LAWNDALE 24 NORTH LAWNDALE 24 NORTH LAWNDALE 24 NORTH LAWNDALE 24 AUSTIN 24 AUSTIN 24 AUSTIN 24 NORTH LAWNDALE 24 WEST GARFIELD PARK 24 NORTH LAWNDALE 24 NORTH LAWNDALE 24 NORTH LAWNDALE 24 WEST GARFIELD PARK 24 NORTH LAWNDALE 24 WEST GARFIELD PARK 24 NORTH LAWNDALE | Verified Verified Verified Verified Verified Verified Partially Verified Unverified | 5/28/1988 - 11/14/1989 - 11/21/2001 - 3/31/1977 9/22/2000 - 11/9/1989 |
| 16-22-213-016-0000 16-14-401-033-0000 16-23-104-020-0000 16-23-306-004-0000 16-23-306-004-0000 16-23-120-007-0000 16-23-101-003-0000 16-22-227-006-0000 16-14-408-003-0000 16-15-411-030-0000 16-15-411-030-0000 16-15-411-030-0000 16-22-109-003-0000 16-22-109-003-0000 16-22-109-003-0000 16-23-103-00000 16-23-103-00000 16-23-103-00000 16-23-103-00000 16-23-103-000000 16-23-103-00000000000000000000000000000000 | 3544 W DOUGLAS BLVD 1338 S KARLOV AVE 3412 W FLOURNOY ST 1216 S LAWNDALE AVE 1611 S LAWNDALE AVE 1637 W DOUGLAS BLVD 1234 S HARDING AVE 1511 S KEELER AVE 3921 W ROOSEVELT RD 4257 W ROOSEVELT RD 4257 W ROOSEVELT RD 4257 W ROOSEVELT RD 4258 W ROOSEVELT RD 4258 W ROOSEVELT RD 4258 W ROOSEVELT RD 4258 W ROOSEVELT RD 4251 W ROOSEVELT RD 4251 W ROOSEVELT RD 4258 KARLOV AVE 1235 S KARLOV AVE 1254 S KEELER AVE 1219 S KARLOV AVE 1219 S KARLOV AVE 1219 S KARLOV ST 4709 W HARRISON ST 4708 W FLOURNOY ST 14708 W FLOURNOY ST 14708 W FLOURNOY ST 14708 W FLOURNOY ST 1222 S AVERS AVE 1245 S INDEPENDENCE BLVD 2111 S PULASKI RD 1847 S HARDING AVE | Owned by City | RT-4 RT-4 RT-4 RT-4 RT-4 RT-4 B3-2 CT-2 RT-4 RS-3 RT-4 RT-4 RT-5 M1-2 B3-2 B3-2 RT-4 RT-4 RT-4 RT-5 M1-2 RT-4 RT-4 RT-5 RT-4 RT-6 RT-7 RT-7 RT-7 RT-1 RT-1 RT-1 RT-1 RT-1 RT-1 RT-1 RT-1 | 24 NORTH LAWNDALE 24 NORTH LAWNDALE 24 RAST GARFIELD PARK 24 NORTH LAWNDALE | Verified Verified Verified Verified Verified Partially Verified Partially Verified Unverified Verified Unverified | 5/28/1988 - 11/14/1989 - 11/21/2001 - 3/31/1977 9/22/2000 - 11/9/1989 |
| 16-22-213-016-0000 16-13-104-020-0000 16-23-306-004-0000 16-23-306-004-0000 16-23-120-007-0000 16-23-100-300-0000 16-22-227-006-0000 16-23-101-003-0000 16-13-101-003-0000 16-13-413-006-0000 16-15-413-006-0000 16-15-413-006-0000 16-22-109-003-00000 16-22-109-003-00000 16-22-206-007-00000 16-23-100-005-00000 16-15-300-005-00000 16-15-300-005-00000 16-15-300-005-00000 16-15-300-005-00000 16-15-300-005-00000 16-23-105-005-00000 16-23-105-005-000000 16-23-105-005-000000000000000000000000000000 | 3544 W DOUGLAS BLVD 1338 S KARLOV AVE 3412 W FLOURNOY ST 1216 S LAWNDALE AVE 1611 S LAWNDALE AVE 1611 S LAWNDALE AVE 1611 S LAWNDALE AVE 1611 S KELER AVE 1511 S KEELER AVE 1511 S KEELER AVE 1511 S KEELER AVE 1511 S KEELER AVE 1512 S KARLOV AVE 1513 S KARLOV AVE 1513 S KARLOV AVE 1514 S KARLOV AVE 1515 S KARLOV AVE 1516 S KARLOV AVE 1517 S TROY ST 1709 W HARRISON ST 1709 W FLOURNOY ST 1604 S PULASKI RD 1847 S W FLOURNOY ST 1622 S AVERS AVE 1245 S INDEPENDENCE BLVD 1511 S PULASKI RD 1847 S HARDING AVE 1555 S CHRISTIANA AVE | Owned by City | RT-4 RT-4 RT-4 RT-4 RT-4 RT-4 RT-4 RT-4 | 24 NORTH LAWNDALE 24 NORTH LAWNDALE 24 RAST GARFIELD PARK 24 NORTH LAWNDALE 24 PAST GARFIELD PARK 24 WEST GARFIELD PARK 24 WEST GARFIELD PARK 24 NORTH LAWNDALE | Verified Verified Verified Verified Verified Verified Partially Verified Verified Unverified | 5/28/1988 - 11/14/1989 - 11/21/2001 - 3/31/1977 9/22/2000 - 11/9/1989 |
| 16-22-213-016-0000 16-14-401-033-0000 16-23-104-020-0000 16-23-306-004-0000 16-23-306-004-0000 16-23-120-007-0000 16-23-101-003-0000 16-23-101-003-0000 16-14-408-003-0000 16-15-411-030-0000 16-15-411-030-0000 16-15-411-030-0000 16-15-411-030-0000 16-15-411-030-0000 16-15-411-030-0000 16-15-411-030-0000 16-15-300-00000 16-15-300-010-0000 16-15-300-010-0000 16-15-300-010-0000 16-15-300-010-0000 16-23-100-005-0000 16-23-100-005-0000 16-23-101-005-0000 16-23-101-005-0000 16-23-101-005-0000 16-23-101-005-0000 16-23-101-005-0000 16-23-101-005-0000 16-23-101-005-0000 16-23-101-005-0000 16-23-101-005-0000 16-23-101-005-0000 16-23-101-005-0000 16-23-101-005-0000 16-23-101-005-0000 16-23-101-005-0000 16-23-101-005-0000 16-23-101-005-0000 16-23-101-005-0000 16-23-101-005-0000 | 3544 W DOUGLAS BLVD 1338 S KARLOV AVE 3412 W FLOURNOY ST 1216 S LAWNDALE AVE 1611 S LAWNDALE AVE 1637 W DOUGLAS BLVD 1234 S HARDING AVE 1511 S KEELER AVE 3921 W ROOSEVELT RD 4257 W ROOSEVELT RD 4257 W ROOSEVELT RD 4257 W ROOSEVELT RD 4258 W ROOSEVELT RD 4258 W ROOSEVELT RD 4258 W ROOSEVELT RD 4258 W ROOSEVELT RD 4251 W ROOSEVELT RD 4251 W ROOSEVELT RD 4251 W ROOSEVELT RD 425 S KARLOV AVE 1254 S KARLOV AVE 1254 S KEELER AVE 1219 S KARLOV AVE 1219 S KARLOV AVE 1219 S KARLOV ST 4709 W HARRISON ST 4709 W HARRISON ST 4709 W HARRISON ST 4709 W FLOURNOY ST 1204 S PULJSKI RD 3947 W ROOSEVELT RD 3853 W FLOURNOY ST 1225 S AVERS AVE 1245 S INDEPENDENCE BLVD 2111 S PULASKI RD 1847 S HARDING AVE 1555 S CHRISTIANA AVE 1256 S ALBANY AVE | Owned by City | RT-4 RT-4 RT-4 RT-4 RT-4 RT-4 B3-2 CT-2 RT-4 RS-3 RT-4 RT-4 RT-5 M1-2 B3-2 B3-2 RT-4 RT-4 RT-4 RT-4 RT-4 RT-4 RT-4 RT-4 | 24 NORTH LAWNDALE 24 NORTH LAWNDALE 24 RAST GARFIELD PARK 24 NORTH LAWNDALE | Verified Verified Verified Verified Verified Partially Verified Partially Verified Unverified | 5/28/1998 - 11/14/1989 - 11/21/2001 - 3/31/1977 9/22/2000 - 11/9/1989 |
| 16-22-213-016-0000 16-13-104-020-0000 16-23-306-004-0000 16-23-306-004-0000 16-23-120-007-0000 16-23-120-007-0000 16-23-101-003-00000 16-22-227-006-0000 16-13-101-003-00000 16-15-413-006-0000 16-15-413-006-0000 16-15-413-006-0000 16-15-413-006-0000 16-22-109-003-00000 16-22-109-003-00000 16-22-109-003-00000 16-22-206-007-00000 16-15-300-0016-00000 16-15-300-0016-00000 16-15-300-0016-00000 16-15-300-0016-00000 16-23-100-005-00000 16-23-107-005-00000 16-23-107-005-00000 16-23-107-005-00000 16-23-107-005-00000 16-23-107-005-00000 16-23-107-005-00000 16-23-25-27-021-00000 16-23-25-27-021-00000 16-23-29-00000 16-23-29-00000 16-23-29-00000 16-23-29-00000 16-23-29-00000 16-23-29-00000 16-23-29-00000 16-23-29-00000 | 3544 W DOUGLAS BLVD 1338 S KARLOV AVE 3412 W FLOURNOY ST 1216 S LAWNDALE AVE 1611 S LAWNDALE AVE 1611 S LAWNDALE AVE 1611 S LAWNDALE AVE 1611 S KARLOV AVE 1511 S KEELER AVE 1511 S KEELER AVE 1511 S KEELER AVE 1512 S KARLOV AVE 1409 S KILBOURN AVE 1409 S KARLOV AVE 1409 S KARLOV AVE 1219 S KARLOV AVE 1217 S TROY ST 4709 W HARRISON ST 4709 W HARRISON ST 4709 W HARRISON ST 1604 S PULASKI RD 3854 W FLOURNOY ST 1604 S PULASKI RD 3854 W FLOURNOY ST 1222 S AVERS AVE 1225 S INDEPENDENCE BLVD 2111 S PULASKI RD 1847 S HARDING AVE 1555 S CHRISTIANA AVE 1550 S KEDZIE AVE 1530 S KEDZIE AVE 1530 S KEDZIE AVE 1530 S KEDZIE AVE | Owned by City | RT-4 RT-4 RT-4 RT-4 RT-4 RT-4 RT-4 RT-3 RT-4 RT-4 RT-4 RT-4 RT-4 RT-4 RT-4 RT-4 | 24 NORTH LAWNDALE 24 NORTH LAWNDALE 24 RAST GARFIELD PARK 24 NORTH LAWNDALE 24 PAST GARFIELD PARK 24 WEST GARFIELD PARK 24 WEST GARFIELD PARK 24 NORTH LAWNDALE | Verified Verified Verified Verified Verified Verified Partially Verified Verified Inverified Unverified | 5/28/1998 - 11/14/1989 - 11/12/2001 - 3/31/1977 - 9/22/2000 - 11/9/1989 |
| 16-22-213-016-0000 16-13-104-020-0000 16-23-104-020-0000 16-23-306-004-0000 16-23-100-007-0000 16-23-100-007-0000 16-23-101-003-0000 16-23-101-003-0000 16-23-101-003-0000 16-13-101-003-0000 16-13-411-030-0000 16-13-411-030-0000 16-13-411-030-0000 16-13-411-030-0000 16-22-109-003-0000 16-22-109-003-0000 16-22-109-003-0000 16-23-101-011-0000 16-13-300-016-0000 16-13-300-016-0000 16-13-300-016-0000 16-23-101-0000 16-23-101-0000 16-23-101-0000 16-23-101-0000 16-23-101-0000 16-23-101-0000 16-23-309-017-0000 16-23-229-029-0000 16-23-229-029-0000 16-24-101-042-0000 16-23-101-042-0000 16-23-101-0000 16-24-101-042-0000 16-23-101-0000 16-24-101-0000 16-23-101-0000 16-24-101-0000 16-24-101-0000 16-24-101-0000 16-24-101-0000 16-24-101-0000 16-24-101-0000 16-24-101-0000 16-24-101-0000 16-24-101-0000 16-24-101-0000 16-24-101-0000 16-23-101-0000 | 3544 W DOUGLAS BLVD 1338 S KARLOV AVE 3412 W FLOURNOY ST 1216 S LAWNDALE AVE 1611 S LAWNDALE AVE 1611 S LAWNDALE AVE 1611 S LAWNDALE AVE 1637 W DOUGLAS BLVD 1234 S HARDING AVE 1511 S KEELER AVE 3921 W ROOSEVELT RD 3551 W LEXINGTON ST 720 S KARLOV AVE 1409 S KILBOURN AVE 1245 S KEELER AVE 1219 S KARLOV AVE 1217 S TROY ST 4709 W HARRISON ST 4709 W HARRISON ST 4709 W HARRISON ST 1604 S PULASKI RD 3947 W ROOSEVELT RD 3853 W FLOURNOY ST 1222 S AVERS AVE 1245 S INDEPENDENCE BLVD 2111 S PULASKI RD 1847 S HARDING AVE 1555 S CHRISTIANA AVE 1256 S ALBANY AVE 1550 S KEDZIE AVE 1336 W 1511 PL 1300 S HARDING AVE | Owned by City | RT-4 RT-4 RT-4 RT-4 RT-4 RT-4 RT-4 RT-4 | 24 NORTH LAWNDALE 24 NORTH LAWNDALE 24 RAST GARFIELD PARK 24 NORTH LAWNDALE 24 WEST GARFIELD PARK 24 WEST GARFIELD PARK 24 WEST GARFIELD PARK 24 NORTH LAWNDALE | Verified Verified Verified Verified Verified Partially Verified Partially Verified Unverified | 5/28/1998 - 11/14/1989 - 11/12/12001 - 3/31/1977 9/22/2000 - 11/9/1989 |
| 16-22-213-016-0000 16-14-401-033-0000 16-23-104-020-0000 16-23-306-004-0000 16-23-306-004-0000 16-23-120-007-00000 16-23-101-003-00000 16-22-227-006-0000 16-14-408-003-0000 16-15-411-030-00000 16-15-411-030-00000 16-15-411-030-00000 16-15-411-030-00000 16-15-411-030-00000 16-15-411-00000000000000000000000000000000 | 3544 W DOUGLAS BLVD 1338 S KARLOV AVE 3412 W FLOURNOY ST 1216 S LAWNDALE AVE 1611 S LAWNDALE AVE 1611 S LAWNDALE AVE 1637 W DOUGLAS BLVD 1234 S HARDING AVE 1511 S KEELER AVE 3921 W ROOSEVELT RD 4257 W ROOSEVELT RD 4257 W ROOSEVELT RD 4257 W ROOSEVELT RD 4258 W ROOSEVELT RD 4251 W RARLOV AVE 1254 S KARLOV AVE 1254 S KARLOV AVE 1254 S KARLOV AVE 1219 S KARLOV AVE 1219 S KARLOV ST 4709 W HARRISON ST 4709 W HARRISON ST 4709 W HARRISON ST 4709 W FLOURNOY ST 1604 S PULASKI RD 3947 W ROOSEVELT RD 3853 W FLOURNOY ST 1225 S AVERS AVE 1245 S INDEPENDENCE BLVD 2111 S PULASKI RD 1847 S HARDING AVE 1555 S CHRISTIANA AVE 1256 S ALBANY AVE 1350 S KEDZIE AVE 1316 W 15TH PL 1300 S HARDING AVE 1634 S PULASKI RD | Owned by City | RT-4 RT-4 RT-4 RT-4 RT-4 RT-4 RT-4 B3-2 CT-2 RT-4 RS-3 RT-4 RT-4 RM-5 M1-2 B3-2 B3-2 RT-4 RT-4 RT-4 RT-4 RT-4 RT-4 RT-5 M1-2 RT-6 RT-7 RT-7 RT-7 RT-7 RT-8 RT-1 RT-1 RT-1 RT-1 RT-1 RT-1 RT-1 RT-1 | 24 NORTH LAWNDALE 24 NORTH LAWNDALE 24 RAST GARFIELD PARK 24 NORTH LAWNDALE | Verified Verified Verified Verified Verified Partially Verified Partially Verified Unverified | 5/28/1998 - 11/14/1989 - 11/12/2001 - 3/31/1977 - 9/22/2000 - 11/9/1989 |
| 16-22-213-016-0000 16-13-104-020-0000 16-23-104-020-0000 16-23-306-004-0000 16-23-120-007-0000 16-23-100-030-0000 16-22-227-006-0000 16-23-101-003-00000 16-13-11-030-0000 16-13-11-030-0000 16-15-11-030-0000 16-15-11-030-0000 16-15-11-030-0000 16-15-11-00000 16-15-11-00000 16-15-11-00000 16-15-100000 16-15-000000 16-15-0000000000000000000000000000000000 | 3544 W DOUGLAS BLVD 1338 S KARLOV AVE 3412 W FLOURNOY ST 1216 S LAWNDALE AVE 1611 S LAWNDALE AVE 1611 S LAWNDALE AVE 1611 S LAWNDALE AVE 1611 S LAWNDALE AVE 1511 S KEELER AVE 1511 S KEELER AVE 1511 S KEELER AVE 1521 W ROOSEVELT RD 3551 W LEXINGTON ST 720 S KARLOV AVE 1409 S KILBOURN AVE 1409 S KILBOURN AVE 1219 S KARLOV AVE 1217 S TROY ST 4709 W HARRISON ST 4709 W HARRISON ST 4709 W HARRISON ST 1604 S PULASKI RD 3854 W FLOURNOY ST 1622 S AVERS AVE 1222 S AVERS AVE 1225 S INDEPENDENCE BLVD 2111 S PULASKI RD 1847 S HARDING AVE 1530 S KEDZIE AVE 1530 S KEDZIE AVE 1530 S HARDING AVE 1530 S HARDING AVE 1530 S HARDING AVE | Owned by City | RT-4 RT-4 RT-4 RT-4 RT-4 RT-4 RT-4 RT-4 | 24 NORTH LAWNDALE 24 NORTH LAWNDALE 24 RAST GARFIELD PARK 24 NORTH LAWNDALE 24 PAST GARFIELD PARK 24 WEST GARFIELD PARK 24 WEST GARFIELD PARK 24 NORTH LAWNDALE | Verified Verified Verified Verified Verified Verified Verified Partially Verified Unverified | 5/28/1998 - 11/14/1989 - 11/12/12001 - 3/31/1977 9/22/2000 - 11/9/1989 |
| 16-22-213-016-0000 16-14-401-033-0000 16-23-104-020-0000 16-23-306-004-0000 16-23-306-004-0000 16-23-120-007-00000 16-23-101-003-00000 16-22-227-006-0000 16-14-408-003-0000 16-15-411-030-00000 16-15-411-030-00000 16-15-411-030-00000 16-15-411-030-00000 16-15-411-030-00000 16-15-411-00000000000000000000000000000000 | 3544 W DOUGLAS BLVD 1338 S KARLOV AVE 3412 W FLOURNOY ST 1216 S LAWNDALE AVE 1611 S LAWNDALE AVE 1611 S LAWNDALE AVE 1637 W DOUGLAS BLVD 1234 S HARDING AVE 1511 S KEELER AVE 3921 W ROOSEVELT RD 4257 W ROOSEVELT RD 4257 W ROOSEVELT RD 4257 W ROOSEVELT RD 4258 W ROOSEVELT RD 4251 W RARLOV AVE 1254 S KARLOV AVE 1254 S KARLOV AVE 1254 S KARLOV AVE 1219 S KARLOV AVE 1219 S KARLOV ST 4709 W HARRISON ST 4709 W HARRISON ST 4709 W HARRISON ST 4709 W FLOURNOY ST 1604 S PULASKI RD 3947 W ROOSEVELT RD 3853 W FLOURNOY ST 1225 S AVERS AVE 1245 S INDEPENDENCE BLVD 2111 S PULASKI RD 1847 S HARDING AVE 1555 S CHRISTIANA AVE 1256 S ALBANY AVE 1350 S KEDZIE AVE 1316 W 15TH PL 1300 S HARDING AVE 1634 S PULASKI RD | Owned by City | RT-4 RT-4 RT-4 RT-4 RT-4 RT-4 RT-4 B3-2 CT-2 RT-4 RS-3 RT-4 RT-4 RM-5 M1-2 B3-2 B3-2 RT-4 RT-4 RT-4 RT-4 RT-4 RT-4 RT-5 M1-2 RT-6 RT-7 RT-7 RT-7 RT-7 RT-8 RT-1 RT-1 RT-1 RT-1 RT-1 RT-1 RT-1 RT-1 | 24 NORTH LAWNDALE 24 NORTH LAWNDALE 24 RAST GARFIELD PARK 24 NORTH LAWNDALE | Verified Verified Verified Verified Verified Partially Verified Partially Verified Unverified | 5/28/1998 - 11/14/1989 - 11/12/12001 - 3/31/1977 9/22/2000 - 11/9/1989 |
| 16-22-213-016-0000 16-13-104-020-0000 16-23-104-020-0000 16-23-306-004-0000 16-23-120-007-0000 16-23-100-030-0000 16-22-227-006-0000 16-23-101-003-00000 16-13-11-030-0000 16-13-11-030-0000 16-15-11-030-0000 16-15-11-030-0000 16-15-11-030-0000 16-15-11-00000 16-15-11-00000 16-15-11-00000 16-15-100000 16-15-000000 16-15-0000000000000000000000000000000000 | 3544 W DOUGLAS BLVD 1338 S KARLOV AVE 3412 W FLOURNOY ST 1216 S LAWNDALE AVE 1611 S LAWNDALE AVE 1611 S LAWNDALE AVE 1611 S LAWNDALE AVE 1611 S LAWNDALE AVE 1511 S KEELER AVE 1511 S KEELER AVE 1511 S KEELER AVE 1521 W ROOSEVELT RD 3551 W LEXINGTON ST 720 S KARLOV AVE 1409 S KILBOURN AVE 1409 S KILBOURN AVE 1219 S KARLOV AVE 1217 S TROY ST 4709 W HARRISON ST 4709 W HARRISON ST 4709 W HARRISON ST 1604 S PULASKI RD 3854 W FLOURNOY ST 1622 S AVERS AVE 1222 S AVERS AVE 1225 S INDEPENDENCE BLVD 2111 S PULASKI RD 1847 S HARDING AVE 1530 S KEDZIE AVE 1530 S KEDZIE AVE 1530 S HARDING AVE 1530 S HARDING AVE 1530 S HARDING AVE | Owned by City | RT-4 RT-4 RT-4 RT-4 RT-4 RT-4 RT-4 RT-4 | 24 NORTH LAWNDALE 24 NORTH LAWNDALE 24 RAST GARFIELD PARK 24 NORTH LAWNDALE 24 PAST GARFIELD PARK 24 WEST GARFIELD PARK 24 WEST GARFIELD PARK 24 NORTH LAWNDALE | Verified Verified Verified Verified Verified Verified Verified Partially Verified Unverified | 5/28/1998 - 11/14/1989 - 11/12/12001 - 3/31/1977 9/22/2000 - 11/9/1989 |
| 16-22-213-016-0000 16-13-104-020-0000 16-23-306-004-0000 16-23-306-004-0000 16-23-120-007-0000 16-23-120-007-0000 16-23-22-70-00000 16-23-202-045-0000 16-13-413-006-0000 16-15-413-006-0000 16-15-413-006-0000 16-15-413-006-0000 16-15-413-006-0000 16-15-413-006-0000 16-15-413-006-0000 16-22-109-003-00000 16-22-109-003-00000 16-23-101-00000 16-23-100-005-00000 16-23-100-005-00000 16-23-100-005-00000 16-23-100-005-00000 16-23-100-005-00000 16-23-100-005-00000 16-23-100-005-00000 16-23-100-005-00000 16-23-100-005-000000 16-23-100-005-000000 16-23-100-005-000000000000000000000000000000 | 3544 W DOUGLAS BLVD 1338 S KARLOV AVE 3412 W FLOURNOY ST 1216 S LAWNDALE AVE 1611 S LAWNDALE AVE 1611 S LAWNDALE AVE 1637 W DOUGLAS BLVD 1234 S HARDING AVE 1511 S KEELER AVE 3921 W ROOSEVELT RD 3551 W LEXINGTON ST 720 S KARLOV AVE 733 S KARLOV AVE 1249 S KARLOV AVE 1254 S KEELER AVE 1219 S KARLOV AVE 1254 S KEELER AVE 1219 S KARLOV ST 4709 W HARRISON ST 4709 W HARRISON ST 4709 W HOURNOY ST 1604 S PULASKI RD 3853 W FLOURNOY ST 1225 S AVERS AVE 1245 S INDEPENDENCE BLVD 1211 S PULASKI RD 1847 S HARDING AVE 1555 S CHRISTIANA AVE 1256 S ALBANY AVE 1350 S KEDZIE AVE 1316 W 15TH PL 1300 S HARDING AVE 1535 S KEDZIE AVE 1316 W 15TH PL 1300 S HARDING AVE 1535 S KEDZIE AVE 1315 K ILDARE AVE 1545 S KILDARE AVE 1545 S KILDARE AVE | Owned by City | RT-4 RT-4 RT-4 RT-4 RT-4 RT-4 RT-4 RT-4 | 24 NORTH LAWNDALE 24 NORTH LAWNDALE 24 RAST GARFIELD PARK 24 NORTH LAWNDALE 24 RAST GARFIELD PARK 24 WEST GARFIELD PARK 24 WEST GARFIELD PARK 24 WEST GARFIELD PARK 24 NORTH LAWNDALE | Verified Verified Verified Verified Verified Verified Partially Verified Verified Unverified | 5/28/1998 - 11/14/1989 - 11/12/12001 - 3/31/1977 9/22/2000 - 11/9/1989 |
| 16-22-213-016-0000 16-13-104-020-0000 16-23-104-020-0000 16-23-306-004-0000 16-23-120-007-0000 16-23-120-007-0000 16-23-101-003-00000 16-23-101-003-00000 16-13-101-003-00000 16-13-411-030-0000 16-15-411-030-0000 16-15-411-030-0000 16-15-411-000000 16-15-101-00000 16-15-101-00000 16-15-300-016-00000 16-15-300-016-00000 16-15-300-016-00000 16-15-300-016-00000 16-15-300-016-00000 16-15-300-016-00000 16-23-107-0000000000000000000000000000000000 | 3544 W DOUGLAS BLVD 1338 S KARLOV AVE 3412 W FLOURNOY ST 1216 S LAWNDALE AVE 1611 S LAWNDALE AVE 1611 S LAWNDALE AVE 1611 S LAWNDALE AVE 1611 S LAWNDALE AVE 1511 S KEELER AVE 1511 S KEELER AVE 1511 S KEELER AVE 1511 S KEELER AVE 1512 S KARLOV AVE 1409 S KILBOURN AVE 1409 S KILBOURN AVE 1219 S KARLOV AVE 1219 S KARLOV AVE 1217 S TROY ST 4709 W HARRISON ST 4709 W HARRISON ST 4709 W HARRISON ST 1604 S PULASKI RD 3854 W FLOURNOY ST 1622 S AVERS AVE 1222 S AVERS AVE 1225 S NIDEPENDENCE BLVD 2111 S PULASKI RD 1847 S HARDING AVE 1555 S CHRISTIANA AVE 1256 S ALBANY AVE 1330 S HARDING AVE 1330 S HARDING AVE 1530 S HARDING AVE 1531 S KILDARE AVE 1545 S KILDARE AVE | Owned by City | RT-4 RT-4 RT-4 RT-4 RT-4 RT-4 RT-4 RT-4 | 24 NORTH LAWNDALE 24 NORTH LAW | Verified Verified Verified Verified Verified Verified Verified Verified Partially Verified Unverified | 5/28/1998 - 11/14/1989 - 11/12/12001 - 3/31/1977 9/22/2000 - 11/9/1989 |
| 16-22-213-016-0000 16-13-104-020-0000 16-23-104-020-0000 16-23-306-004-0000 16-23-100-007-0000 16-23-120-007-0000 16-23-120-007-0000 16-23-101-003-0000 16-23-101-003-0000 16-23-101-003-0000 16-13-411-030-0000 16-13-411-030-0000 16-13-411-030-0000 16-13-411-030-0000 16-22-109-003-0000 16-22-109-003-0000 16-22-109-003-0000 16-23-101-0000 16-23-101-0000 16-23-101-0000 16-23-101-0000 16-23-101-0000 16-23-101-0000 16-23-101-0000 16-23-101-0000 16-23-101-0000 16-23-101-0000 16-23-101-0000 16-23-101-0000 16-23-101-0000 16-23-101-0000 16-23-101-0000 16-23-101-0000 16-23-101-0000 16-23-101-0000 16-23-101-0000 16-23-101-0000 16-23-101-0000 16-23-101-0000 16-23-101-0000 16-23-101-0000 16-23-101-0000 16-23-101-0000 16-23-101-0000 16-23-101-0000 16-23-101-0000 16-23-101-0000 16-23-101-0000 16-23-101-0000 16-23-101-0000 16-23-101-0000 16-23-101-0000 16-23-101-0000 16-23-101-0000 16-23-101-0000 16-23-101-0000 16-23-101-0000 | 3544 W DOUGLAS BLVD 1338 S KARLOV AVE 3412 W FLOURNOY ST 1216 S LAWNDALE AVE 1611 S LAWNDALE AVE 1611 S LAWNDALE AVE 1637 W DOUGLAS BLVD 1234 S HARDING AVE 1511 S KEELER AVE 3921 W ROOSEVELT RD 4257 W ROOSEVELT RD 4257 W ROOSEVELT RD 4257 W ROOSEVELT RD 4258 W ROOSEVELT RD 4258 W ROOSEVELT RD 4258 W ROOSEVELT RD 4251 W ROOSEVELT RD 4258 KARLOV AVE 1235 S KARLOV AVE 1249 S KIRBOURN AVE 1254 S KEELER AVE 1219 S KARLOV AVE 1219 S KARLOV AVE 1219 S RAVE 1219 S KARLOV AVE 1219 S KARLOV AVE 1219 S KARLOV AVE 1219 S ROUNOY ST 4708 W HARRISON ST 4708 W FLOURNOY ST 1022 S AVERS AVE 1245 S INDEPENDENCE BLVD 1211 S PULASKI RD 1847 S HARDING AVE 1555 S CHRISTIANA AVE 1256 S ALBANY AVE 1530 S KEDZIE AVE 1316 W 15TH PL 1300 S HARDING AVE 1634 S PULASKI RD 1517 S KILDARE AVE 1541 S KILDARE AVE 1541 S KILDARE AVE 1541 S KILDARE AVE | Owned by City | RT-4 RT-4 RT-4 RT-4 RT-4 RT-4 RT-4 RT-4 | 24 NORTH LAWNDALE | Verified Verified Verified Verified Verified Verified Partially Verified Verified Partially Verified Unverified | 5/28/1998 - 11/14/1989 - 11/12/12001 - 3/31/1977 9/22/2000 - 11/9/1989 |
| 16-22-213-016-0000 16-13-104-020-0000 16-23-306-004-0000 16-23-306-004-0000 16-23-100-007-0000 16-23-100-007-0000 16-23-22-27-006-0000 16-23-202-045-0000 16-13-413-006-0000 16-15-413-006-0000 16-15-413-006-0000 16-15-413-006-0000 16-15-413-006-0000 16-15-413-006-0000 16-15-413-006-0000 16-15-413-006-0000 16-15-413-006-0000 16-15-30-007-00000 16-15-30-007-00000 16-15-30-007-00000 16-15-30-007-00000 16-23-107-007-00000 16-23-107-007-00000 16-23-107-007-00000 16-23-107-007-00000 16-23-107-007-00000 16-23-107-007-00000 16-23-107-007-00000 16-23-107-007-00000 16-23-107-007-00000 16-23-107-007-00000 16-23-107-007-00000 16-23-107-007-00000 16-23-107-007-00000 16-23-107-007-00000 16-23-107-007-00000 16-23-107-007-00000 16-23-107-00000 16-23-225-015-00000 16-22-225-015-00000 16-22-225-015-00000 16-22-225-015-00000 16-22-225-018-00000 16-22-225-018-00000 16-22-225-018-00000 16-22-225-018-00000 16-22-225-018-00000 16-22-225-018-00000 16-22-225-018-00000 16-22-225-018-00000 16-22-225-018-00000 16-22-225-018-00000 16-22-225-018-00000 16-22-225-018-00000 16-22-225-018-00000 16-22-225-018-00000 16-22-225-018-00000 16-22-225-018-00000 16-22-225-018-00000 16-22-225-018-00000 16-22-225-018-00000 16-22-225-018-00000 16-22-225-018-00000 16-22-225-018-00000 16-22-225-018-00000 16-22-225-018-00000 16-22-225-018-00000 16-22-225-018-00000 16-22-225-018-00000 16-22-225-018-00000 16-22-225-018-00000 16-22-225-018-00000 16-22-225-018-00000 16-22-225-018-00000 16-22-225-018-00000 | 3544 W DOUGLAS BLVD 1338 S KARLOV AVE 3412 W FLOURNOY ST 1216 S LAWNDALE AVE 1611 S LAWNDALE AVE 1611 S LAWNDALE AVE 1637 W DOUGLAS BLVD 1234 S HARDING AVE 1511 S KEELER AVE 3921 W ROOSEVELT RD 3551 W LEXINGTON ST 720 S KARLOV AVE 733 S KARLOV AVE 1249 S KARLOV AVE 1254 S KEELER AVE 1219 S KARLOV AVE 1254 S KEELER AVE 1219 S KARLOV AVE 1275 TROY ST 4709 W HARRISON ST 4709 W HARRISON ST 4708 W FLOURNOY ST 1604 S PULASKI RD 3847 W FLOURNOY ST 1225 S AVERS AVE 1245 S INDEPENDENCE BLVD 1211 S PULASKI RD 1847 S HARDING AVE 1555 S CHRISTIANA AVE 1556 S ALBANY AVE 1360 W 15TH PL 1300 S HARDING AVE 1316 W 15TH PL 1300 S HARDING AVE 1541 S KILDARE AVE 1545 S KILDARE AVE 1545 S KILDARE AVE 1545 S KILDARE AVE 1545 S KILDARE AVE 1541 S KILDARE AVE | Owned by City | RT-4 RT-4 RT-4 RT-4 RT-4 RT-4 RT-4 RT-4 | 24 NORTH LAWNDALE 24 NORTH LAWNDALE 24 RAST GARFIELD PARK 24 NORTH LAWNDALE 24 RAST GARFIELD PARK 24 WEST GARFIELD PARK 24 WEST GARFIELD PARK 24 WEST GARFIELD PARK 24 NORTH LAWNDALE 24 NORTH L | Verified Verified Verified Verified Verified Verified Verified Partially Verified Unverified | 5/28/1998 - 11/14/1989 - 11/12/12001 - 3/31/1977 9/22/2000 - 11/9/1989 |
| 16-22-213-016-0000 16-13-104-020-0000 16-23-306-004-0000 16-23-306-004-0000 16-23-120-007-0000 16-23-120-007-0000 16-23-101-003-00000 16-23-101-003-00000 16-13-101-003-00000 16-13-101-003-00000 16-15-113-006-0000 16-15-113-006-0000 16-15-113-006-0000 16-15-113-006-0000 16-15-100-0000 16-15-300-016-00000 16-15-300-016-00000 16-15-300-016-00000 16-15-300-016-00000 16-13-300-017-0000000000000000000000000000 | 3544 W DOUGLAS BLVD 1338 S KARLOV AVE 3412 W FLOURNOY ST 1216 S LAWNDALE AVE 1611 S LAWNDALE AVE 1611 S LAWNDALE AVE 1611 S LAWNDALE AVE 1611 S LAWNDALE AVE 1511 S KEELER AVE 1511 S KEELER AVE 1511 S KEELER AVE 1511 S KEELER AVE 1512 S KARLOV AVE 1409 S KILBOURN AVE 1409 S KILBOURN AVE 1295 S KARLOV AVE 1217 S TROY ST 1604 S PULASKI RD 3947 W ROOSEVELT RD 3853 W FLOURNOY ST 1622 S AVERS AVE 1222 S AVERS AVE 1225 S NEDEPENDENCE BLVD 2111 S PULASKI RD 1847 S HARDING AVE 1530 S KEDZIE AVE 1530 S KEDZIE AVE 1530 S KEDZIE AVE 1530 S HARDING AVE 1530 S HARDING AVE 1541 S KILDARE AVE 1541 S KILDARE AVE 1541 S KILDARE AVE 1545 S KILDARE AVE | Owned by City | RT-4 RT-4 RT-4 RT-4 RT-4 RT-4 RT-4 RT-4 | 24 NORTH LAWNDALE 24 NORTH LAW | Verified Verified Verified Verified Verified Verified Verified Verified Partially Verified Unverified | 5/28/1998 - 11/14/1989 - 11/12/2001 - 3/31/1977 - 9/22/2000 - 11/9/1989 |
| 16-22-213-016-0000 16-13-104-020-0000 16-23-104-020-0000 16-23-306-004-0000 16-23-120-007-0000 16-23-120-007-0000 16-23-120-007-0000 16-23-101-003-0000 16-23-101-003-0000 16-13-101-003-0000 16-13-11-030-0000 16-13-11-030-0000 16-13-11-030-0000 16-13-11-00000 16-13-101-00000 16-13-101-00000 16-13-300-010-0000 16-13-300-010-0000 16-13-300-010-0000 16-13-300-010-0000 16-13-300-010-0000 16-13-300-010-0000 16-23-102-0000 16-23-102-0000 16-23-102-0000 16-23-102-0000 16-23-102-0000 16-23-102-0000 16-23-102-0000 16-23-102-0000 16-23-102-0000 16-23-102-0000 16-23-102-0000 16-23-102-0000 16-23-102-0000 16-23-102-0000 16-23-102-0000 16-23-102-0000 16-23-102-0000 16-23-102-0000 16-23-102-0000 16-23-102-0000 16-22-102-0000 16-22-102-0000 16-22-102-0000 16-22-102-0000 16-22-102-0000 16-22-11-02-0000 16-23-11-02-0000 16-23-11-02-0000 | 3544 W DOUGLAS BLVD 1338 S KARLOV AVE 3412 W FLOURNOY ST 1216 S LAWNDALE AVE 1611 S LAWNDALE AVE 1611 S LAWNDALE AVE 1637 W DOUGLAS BLVD 1234 S HARDING AVE 1511 S KEELER AVE 3921 W ROOSEVELT RD 4257 W ROOSEVELT RD 4257 W ROOSEVELT RD 4257 W ROOSEVELT RD 4258 W ROOSEVELT RD 4258 W ROOSEVELT RD 4258 W ROOSEVELT RD 4258 KARLOV AVE 1239 S KARLOV AVE 1249 S KARLOV AVE 1254 S KEELER AVE 1219 S KARLOV AVE 1219 S KARLOV AVE 1219 S KARLOV AVE 1219 S TROY ST 4709 W HARRISON ST 4708 W FLOURNOY ST 1604 S PULASKI RD 3947 W ROOSEVELT RD 3853 W FLOURNOY ST 1222 S AVERS AVE 1245 S INDEPENDENCE BLVD 1211 S PULASKI RD 1847 S HARDING AVE 1555 S CHRISTIANA AVE 1556 S ALBANY AVE 1530 S KEDZIE AVE 1316 W 15TH PL 1300 S HARDING AVE 1541 S KILDARE AVE 1545 S KILDARE AVE 1538 S TRIPP AVE 1414 S KEDVALE AVE 3526 W ROOSEVELT RD 3652 W 16TH ST 825 S KILDARE AVE | Owned by City | RT-4 RT-4 RT-4 RT-4 RT-4 RT-4 RT-4 RT-3 RT-4 RT-5 RT-4 RT-5 RT-4 RT-5 RT-4 RT-4 RT-5 RT-4 RT-4 RT-5 RT-4 RT-4 RT-4 RT-4 RT-4 RT-4 RT-4 RT-4 | 24 NORTH LAWNDALE 24 NORTH LAW | Verified Verified Verified Verified Verified Verified Partially Verified Unverified | 5/28/1998 - 11/14/1989 - 11/12/12001 - 3/31/1977 9/22/2000 - 11/9/1989 |
| 16-22-213-016-0000 16-13-104-020-0000 16-23-306-004-0000 16-23-306-004-0000 16-23-120-007-0000 16-23-120-007-0000 16-23-22-27-006-0000 16-13-413-006-0000 16-13-413-006-0000 16-15-413-006-0000 16-15-413-006-0000 16-15-413-006-0000 16-15-413-006-0000 16-15-413-006-0000 16-15-413-006-0000 16-15-13-00-0000 16-15-13-00-0000 16-15-30-0000 16-15-30-0000 16-15-30-0000 16-15-30-0000 16-13-30-0000 16-23-317-005-0000 16-23-317-005-0000 16-23-317-005-0000 16-23-317-005-0000 16-23-317-005-0000 16-23-317-005-0000 16-23-317-017-0000 16-23-317-017-0000 16-23-25-016-0000 16-22-25-016-0000 16-22-25-016-0000 16-22-25-016-0000 16-22-25-016-0000 16-22-25-016-0000 16-22-25-016-0000 16-22-215-015-0000 16-22-215-015-0000 16-22-215-015-0000 16-22-215-015-0000 16-22-215-015-0000 16-22-215-015-0000 16-22-215-015-0000 16-23-128-03-0000 16-23-128-03-0000 16-23-128-03-0000 16-23-128-03-0000 16-23-13-30-0000 | 3544 W DOUGLAS BLVD 1338 S KARLOV AVE 3412 W FLOURNOY ST 1216 S LAWNDALE AVE 1611 S LAWNDALE AVE 1611 S LAWNDALE AVE 1611 S LAWNDALE AVE 1637 W DOUGLAS BLVD 1234 S HARDING AVE 1511 S KEELER AVE 3921 W ROOSEVELT RD 3551 W LEXINGTON ST 720 S KARLOV AVE 733 S KARLOV AVE 1249 S KARLOV AVE 1254 S KEELER AVE 1219 S KARLOV AVE 1254 S KEELER AVE 1219 S KARLOV AVE 1245 S KORLOV AVE 1254 S WELDENG ST 4709 W HARRISON ST 4709 W HARRISON ST 4709 W HARRISON ST 4708 W FLOURNOY ST 1604 S PULASKI RD 3843 W FLOURNOY ST 1225 A VERSA AVE 1245 S INDEPENDENCE BLVD 1211 S PULASKI RD 1847 S HARDING AVE 1555 S CHRISTIANA AVE 1256 S ALBANY AVE 1360 W 15TH PL 1300 S HARDING AVE 1513 S KEDZIE AVE 1316 W 15TH PL 1310 S HARDING AVE 1541 S KILDARE AVE 1545 S KILDARE AVE | Owned by City | RT-4 RT-4 RT-4 RT-4 RT-4 RT-4 RT-4 RT-3 RT-4 RT-4 RT-4 RT-4 RT-4 RT-4 RT-4 RT-4 | 24 NORTH LAWNDALE 24 NORTH LAWNDALE 24 RAST GARFIELD PARK 24 NORTH LAWNDALE 24 RAST GARFIELD PARK 24 WEST GARFIELD PARK 24 WEST GARFIELD PARK 24 WEST GARFIELD PARK 24 NORTH LAWNDALE 24 NORTH L | Verified Verified Verified Verified Verified Verified Verified Partially Verified Verified Unverified | 5/28/1998 - 11/14/1989 - 11/12/2001 - 3/31/1977 - 9/22/2000 - 11/9/1989 |
| 16-22-213-016-0000 16-13-104-020-0000 16-23-104-020-0000 16-23-306-004-0000 16-23-120-007-0000 16-23-120-007-0000 16-23-120-007-0000 16-23-101-003-0000 16-23-101-003-0000 16-13-101-003-0000 16-13-11-030-0000 16-13-11-030-0000 16-13-11-030-0000 16-13-11-00000 16-13-101-00000 16-13-101-00000 16-13-300-010-0000 16-13-300-010-0000 16-13-300-010-0000 16-13-300-010-0000 16-13-300-010-0000 16-13-300-010-0000 16-23-102-0000 16-23-102-0000 16-23-102-0000 16-23-102-0000 16-23-102-0000 16-23-102-0000 16-23-102-0000 16-23-102-0000 16-23-102-0000 16-23-102-0000 16-23-102-0000 16-23-102-0000 16-23-102-0000 16-23-102-0000 16-23-102-0000 16-23-102-0000 16-23-102-0000 16-23-102-0000 16-23-102-0000 16-23-102-0000 16-22-102-0000 16-22-102-0000 16-22-102-0000 16-22-102-0000 16-22-102-0000 16-22-11-02-0000 16-23-11-02-0000 16-23-11-02-0000 | 3544 W DOUGLAS BLVD 1338 S KARLOV AVE 3412 W FLOURNOY ST 1216 S LAWNDALE AVE 1611 S LAWNDALE AVE 1611 S LAWNDALE AVE 1637 W DOUGLAS BLVD 1234 S HARDING AVE 1511 S KEELER AVE 3921 W ROOSEVELT RD 4257 W ROOSEVELT RD 4257 W ROOSEVELT RD 4257 W ROOSEVELT RD 4258 W ROOSEVELT RD 4258 W ROOSEVELT RD 4258 W ROOSEVELT RD 4258 KARLOV AVE 1239 S KARLOV AVE 1249 S KARLOV AVE 1254 S KEELER AVE 1219 S KARLOV AVE 1219 S KARLOV AVE 1219 S KARLOV AVE 1219 S TROY ST 4709 W HARRISON ST 4708 W FLOURNOY ST 1604 S PULASKI RD 3947 W ROOSEVELT RD 3853 W FLOURNOY ST 1222 S AVERS AVE 1245 S INDEPENDENCE BLVD 1211 S PULASKI RD 1847 S HARDING AVE 1555 S CHRISTIANA AVE 1556 S ALBANY AVE 1530 S KEDZIE AVE 1316 W 15TH PL 1300 S HARDING AVE 1541 S KILDARE AVE 1545 S KILDARE AVE 1538 S TRIPP AVE 1414 S KEDVALE AVE 3526 W ROOSEVELT RD 3652 W 16TH ST 825 S KILDARE AVE | Owned by City | RT-4 RT-4 RT-4 RT-4 RT-4 RT-4 RT-4 RT-3 RT-4 RT-5 RT-4 RT-5 RT-4 RT-5 RT-4 RT-4 RT-5 RT-4 RT-4 RT-5 RT-4 RT-4 RT-4 RT-4 RT-4 RT-4 RT-4 RT-4 | 24 NORTH LAWNDALE 24 NORTH LAW | Verified Verified Verified Verified Verified Verified Partially Verified Unverified | 5/28/1998 - 11/14/1989 - 11/12/12001 - 3/31/1977 9/22/2000 - 11/9/1989 |
| 16-22-213-016-0000 16-13-104-020-0000 16-23-306-004-0000 16-23-306-004-0000 16-23-120-007-0000 16-23-120-007-0000 16-23-101-003-00000 16-23-101-003-00000 16-13-101-003-00000 16-13-101-003-00000 16-15-411-030-00000 16-15-411-030-00000 16-15-411-030-00000 16-15-411-030-00000 16-15-300-00000 16-15-300-00000 16-15-300-00000000000000000000000000000000 | 3544 W DOUGLAS BLVD 1338 S KARLOV AVE 1318 S KARLOV AVE 3412 W FLOURNOY ST 1216 S LAWNDALE AVE 1611 S LAWNDALE AVE 1611 S LAWNDALE AVE 1611 S LAWNDALE AVE 1611 S LAWNDALE AVE 1511 S KEELER AVE 1511 S KEELER AVE 1511 S KEELER AVE 1511 S KEELER AVE 1295 S KARLOV AVE 1409 S KILBOURN AVE 1409 S KILBOURN AVE 1254 S KEELER AVE 1219 S KARLOV AVE 1217 S TROY ST 1604 S PULASKI RD 3947 W ROOSEVELT RD 3853 W FLOURNOY ST 1622 S AVERS AVE 1222 S AVERS AVE 1225 S NEDEPENDENCE BLVD 2111 S PULASKI RD 1847 S HARDING AVE 1530 S KEDZIE AVE 1530 S KEDZIE AVE 1530 S HARDING AVE 1530 S HARDING AVE 1531 S KILDARE AVE 1541 S KILDARE AVE 1541 S KILDARE AVE 1545 S KILDARE AVE 1541 S KUDARE AVE | Owned by City | RT-4 RT-4 RT-4 RT-4 RT-4 RT-4 RT-4 RT-4 | 24 NORTH LAWNDALE 24 NORTH LAWNDALE 24 RAST GARRIELD PARK 24 NORTH LAWNDALE 24 NORTH | Verified Verified Verified Verified Verified Verified Verified Partially Verified Unverified | 5/28/1998 - 11/14/1989 - 11/12/12001 - 3/31/1977 9/22/2000 - 11/9/1989 |
| 16-22-213-016-0000 16-13-104-020-0000 16-23-104-020-0000 16-23-306-004-0000 16-23-120-007-0000 16-23-120-007-0000 16-23-120-007-0000 16-23-101-003-0000 16-23-101-003-0000 16-13-101-003-0000 16-13-11-03-0000 16-13-11-03-0000 16-13-11-03-0000 16-13-11-03-0000 16-13-101-0000 16-13-300-010-0000 16-13-300-010-0000 16-13-300-010-0000 16-13-300-010-0000 16-13-300-010-0000 16-13-300-010-0000 16-13-300-010-0000 16-23-101-0000 16-23-101-0000 16-23-101-0000 16-23-101-0000 16-23-101-0000 16-23-101-0000 16-23-229-029-0000 16-24-101-010-0000 16-23-229-029-0000 16-24-105-021-0000 16-23-102-0000 16-23-102-0000 16-23-102-0000 16-23-103-0000 16-23-103-0000 16-23-103-0000 16-23-103-0000 16-23-103-0000 16-23-13-0000 16-23-13-0000 16-23-13-0000 16-23-13-0000 16-23-13-00000 16-23-13-00000 16-23-13-00000 16-23-13-00000 16-23-13-00000 16-23-13-00000 16-23-13-00000 16-23-13-00000 16-23-13-00000 16-23-13-03-0000 | 3544 W DOUGLAS BLVD 1338 S KARLOV AVE 3412 W FLOURNOY ST 1216 S LAWNDALE AVE 1611 S LAWNDALE AVE 1611 S LAWNDALE AVE 1637 W DOUGLAS BLVD 1234 S HARDING AVE 1511 S KEELER AVE 3921 W ROOSEVELT RD 4257 W ROOSEVELT RD 4257 W ROOSEVELT RD 4257 W ROOSEVELT RD 4258 W ROOSEVELT RD 4258 S KARLOV AVE 1239 S KARLOV AVE 1240 S KIRBOURN AVE 1254 S KARLOV AVE 1254 S KARLOV AVE 1219 S TROY ST 4709 W HARRISON ST 4708 W FLOURNOY ST 1604 S PULASKI RD 3947 W ROOSEVELT RD 3853 W FLOURNOY ST 1225 S AUENS AVE 1245 S INDEPENDENCE BLVD 1211 S PULASKI RD 1847 S HARDING AVE 1555 S CHRISTIANA AVE 1550 S ALBANY AVE 1530 S KEDZIE AVE 1316 W 15TH PL 1300 S HARDING AVE 1541 S KILDARE AVE 1545 S KILDARE AVE | Owned by City | RT-4 RT-4 RT-4 RT-4 RT-4 RT-4 RT-4 RT-3 RT-4 RT-5 RT-4 RT-5 RT-4 RT-5 RT-4 RT-5 RT-4 RT-5 RT-4 RT-6 RT-7 RT-7 RT-7 RT-7 RT-7 RT-7 RT-7 RT-7 | 24 NORTH LAWNDALE 24 NORTH LAWNDALE 24 RAST GARFIELD PARK 24 NORTH LAWNDALE 24 NORTH | Verified Verified Verified Verified Verified Verified Partially Verified Verified Partially Verified Unverified | 5/28/1998 - 11/14/1989 - 11/12/12001 - 3/31/1977 9/22/2000 - 11/9/1989 |
| 16-22-213-016-0000 16-13-104-020-0000 16-23-306-004-0000 16-23-306-004-0000 16-23-120-007-0000 16-23-120-007-0000 16-23-22-27-006-0000 16-23-202-045-0000 16-13-413-006-0000 16-15-413-006-0000 16-15-413-006-0000 16-15-413-006-0000 16-15-413-006-0000 16-15-413-006-0000 16-15-413-006-0000 16-15-13-006-0000 16-15-13-006-0000 16-15-300-016-0000 16-15-300-016-0000 16-15-300-016-0000 16-13-309-017-0000 16-23-107-0000 16-23-107-0000 16-23-107-0000 16-23-107-0000 16-23-107-0000 16-23-107-0000 16-23-107-017-0000 16-23-107-017-0000 16-23-107-017-0000 16-23-107-017-0000 16-23-107-017-0000 16-23-107-017-0000 16-23-107-017-0000 16-23-107-017-0000 16-23-107-017-0000 16-23-107-017-0000 16-23-107-017-0000 16-23-107-017-0000 16-23-107-017-0000 16-23-107-017-0000 16-23-107-017-0000 16-23-107-017-0000 16-23-107-017-0000 16-23-107-017-0000 16-23-107-017-0000 16-23-107-017-0000 16-23-107-017-0000 16-23-107-017-0000 16-23-107-017-0000 16-23-107-017-0000 16-23-107-017-0000 16-23-107-017-0000 16-23-107-017-0000 16-23-107-017-0000 16-23-107-017-0000 16-23-107-017-0000 16-23-107-017-0000 16-23-107-017-0000 16-23-107-017-0000 16-23-107-017-0000 16-23-107-017-0000 16-23-107-017-0000 16-23-107-017-0000 16-23-107-017-0000 16-23-107-017-0000 16-23-107-017-0000 16-23-107-017-0000 16-23-107-017-0000 16-23-107-017-0000 16-23-107-017-0000 16-23-107-017-0000 16-23-107-017-0000 16-23-107-017-0000 16-23-107-017-0000 16-23-107-017-0000 16-23-107-017-0000 16-23-107-017-0000 16-23-107-017-0000 16-23-107-017-0000 16-23-107-017-0000 16-23-107-017-0000 16-23-107-017-0000 16-23-107-017-0000 16-23-107-017-0000 16-23-107-017-0000 16-23-107-017-0000 16-23-107-017-0000 16-23-107-017-0000 16-23-107-017-0000 16-23-107-017-0000 | 3544 W DOUGLAS BLVD 1338 S KARLOV AVE 13412 W FLOURNOY ST 1216 S LAWNDALE AVE 1611 S LAWNDALE AVE 1611 S LAWNDALE AVE 1637 W DOUGLAS BLVD 1234 S HARDING AVE 1511 S KEELER AVE 3921 W ROOSEVELT RD 3551 W LEXINGTON ST 720 S KARLOV AVE 733 S KARLOV AVE 1249 S KILBOURN AVE 1254 S KEELER AVE 1219 S KARLOV AVE 1254 S KEELER AVE 1219 S KARLOV AVE 1245 S KORLOV AVE 1254 S WELDENG ST 4709 W HARRISON ST 4709 W HARRISON ST 4709 W HARRISON ST 4708 W FLOURNOY ST 1604 S PULASKI RD 3843 W FLOURNOY ST 1225 S AVERS AVE 1245 S INDEPENDENCE BLVD 1211 S PULASKI RD 1355 S CHRISTIANA AVE 1256 S ALBANY AVE 1350 S KEDZIE AVE 1316 W 15TH PL 1300 S HARDING AVE 1541 S KILDARE AVE 1541 S KILDARE AVE 1541 S KILDARE AVE 1545 S KILDARE AVE 1546 S CHRISTIANA AVE 1141 S KEDVALE AVE 1158 S KOSTNER AVE 1151 S CENTRAL PARK AVE | Owned by City | RT-4 RT-4 RT-4 RT-4 RT-4 RT-4 RT-4 RT-3 RT-4 RT-4 RT-4 RT-4 RT-4 RT-4 RT-4 RT-4 | 24 NORTH LAWNDALE 24 NORTH LAWNDALE 24 RAST GARFIELD PARK 24 NORTH LAWNDALE 25 SOUTH LAWNDALE 26 NORTH LAWNDALE 27 NORTH LAWNDALE 28 SOUTH LAWNDALE 28 SOUTH LAWNDALE 28 NORTH LAWNDALE 28 SOUTH LAWNDALE 28 NORTH LAWNDALE 28 NORTH LAWNDALE 28 NORTH LAWNDALE 28 NORTH LAWNDALE 29 NORTH LAWNDALE 24 NORTH LAWNDALE 24 NORTH LAWNDALE 24 NORTH LAWNDALE 25 NORTH LAWNDALE 26 NORTH LAWNDALE 27 NORTH LAWNDALE 28 NORTH LAWNDALE 29 NORTH LAWNDALE 24 NORTH LAWNDALE 24 NORTH LAWNDALE 25 NORTH LAWNDALE 26 NORTH LAWNDALE 27 NORTH LAWNDALE 27 NORTH LAWNDALE 28 NORTH LAWNDALE 29 NORTH LAWNDALE 24 NORTH LAWNDALE 24 NORTH LAWNDALE 25 NORTH LAWNDALE 26 NORTH LAWNDALE 27 NORTH LAWNDALE 27 NORTH LAWNDALE 28 NORTH LAWNDALE 29 NORTH LAWNDALE 29 NORTH LAWNDALE 20 NORTH LAWNDALE 24 NORTH LAWNDALE 25 NORTH LAWNDALE 26 NORTH LAWNDALE 27 NORTH LAWNDALE 27 NORTH LAWNDALE 28 NORTH LAWNDALE 29 NORTH LAWNDALE 29 NORTH LAWNDALE 20 NORTH LAWNDALE 20 NORTH LAWNDALE 21 NORTH LAWNDALE 24 NORTH LAWNDALE 24 NORTH LAWNDALE 25 NORTH LAWNDALE 26 NORTH | Verified Verified Verified Verified Verified Verified Verified Partially Verified Verified Unverified | 5/28/1998 - 11/14/1989 - 11/12/12001 - 3/31/1977 9/22/2000 - 11/9/1989 |
| 16-22-213-016-0000 16-13-104-020-0000 16-23-306-004-0000 16-23-306-004-0000 16-23-120-007-0000 16-23-100-030-0000 16-23-101-003-00000 16-23-101-003-00000 16-13-101-003-00000 16-13-101-003-00000 16-13-101-003-00000 16-13-11-03-00000 16-13-11-03-00000 16-13-11-03-00000 16-13-13-000-0000 16-13-13-000-0000 16-13-13-00-0000 16-13-300-016-00000 16-13-300-016-00000 16-13-300-016-00000 16-23-102-00000 16-23-102-00000 16-23-103-00000 16-23-103-00000 16-23-103-00000 16-23-103-00000 16-23-103-00000 16-23-103-00000 16-23-103-00000 16-23-103-00000 16-23-103-00000 16-23-103-00000 16-23-103-00000 16-23-103-000000 16-23-103-00000000000000000000000000000000 | 3544 W DOUGLAS BLVD 1338 S KARLOV AVE 13412 W FLOURNOY ST 1216 S LAWNDALE AVE 1611 S LAWNDALE AVE 1611 S LAWNDALE AVE 1637 W DOUGLAS BLVD 1234 S HARDING AVE 1511 S KEELER AVE 3921 W ROOSEVELT RD 4257 W ROOSEVELT RD 4257 W ROOSEVELT RD 4257 W ROOSEVELT RD 4257 W ROOSEVELT RD 4251 W REVINCTON ST 720 S KARLOV AVE 1234 S KARLOV AVE 1249 S KARLOV AVE 1249 S KARLOV AVE 1219 S KARLOV AVE 1219 S KARLOV AVE 1219 S KARLOV AVE 1219 S KARLOV AVE 1217 S TROY ST 4709 W HARRISON ST 4708 W FLOURNOY ST 1604 S PULASKI RD 3947 W ROOSEVELT RD 3853 W FLOURNOY ST 1222 S AVERS AVE 1245 S INDEPENDENCE BLVD 1211 S PULASKI RD 1847 S HARDING AVE 1555 S CHRISTIANA AVE 1530 S KEDZIE AVE 1316 W 15TH PL 1300 S HARDING AVE 1531 S KILDARE AVE 1541 S KILDARE AVE 1545 S KILDARE AVE | Owned by City | RT-4 RT-4 RT-4 RT-4 RT-4 RT-4 RT-4 RT-5 RT-4 RT-5 RT-4 RT-5 RT-4 RT-5 RT-4 RT-6 RT-6 RT-6 RT-7 RT-7 RT-7 RT-7 RT-7 RT-7 RT-7 RT-7 | 24 NORTH LAWNDALE 24 NORTH LAW | Verified Verified Verified Verified Verified Verified Verified Partially Verified Unverified | 5/28/1998 - 11/14/1989 - 11/12/12001 - 3/31/1977 9/22/2000 - 11/9/1989 |
| 16-22-213-016-0000 16-13-104-020-0000 16-23-306-004-0000 16-23-306-004-0000 16-23-120-007-0000 16-23-120-007-0000 16-23-22-27-006-0000 16-23-202-045-0000 16-13-413-006-0000 16-15-413-006-0000 16-15-413-006-0000 16-15-413-006-0000 16-15-413-006-0000 16-15-413-006-0000 16-15-413-006-0000 16-15-413-006-0000 16-15-30-016-0000 16-15-30-016-0000 16-15-30-016-0000 16-15-30-016-0000 16-15-30-016-0000 16-15-30-016-0000 16-15-30-016-0000 16-23-107-00000 16-23-107-0000 16-23-107-017-0000 16-23-107-017-0000 16-23-107-017-0000 16-23-107-017-0000 16-23-107-017-0000 16-23-107-017-0000 16-23-107-017-0000 16-23-107-017-0000 16-23-107-017-0000 16-23-107-017-0000 16-23-107-017-0000 16-23-107-017-0000 16-23-13-01-01000 16-23-13-01-01000 16-23-13-01-01000 16-23-13-01-01000 16-23-128-034-0000 16-23-128-034-0000 16-23-128-034-0000 16-23-128-034-0000 16-23-128-034-0000 16-23-33-7-042-0000 16-23-33-7-042-0000 16-23-33-7-042-0000 16-23-33-7-042-0000 16-23-33-7-042-00000 16-23-33-0000 16-23-33-0000 16-23-30-0000 16-23-30-0000 | 3544 W DOUGLAS BLVD 1338 S KARLOV AVE 3412 W FLOURNOY ST 1216 S LAWNDALE AVE 1611 S LAWNDALE AVE 1611 S LAWNDALE AVE 1637 W DOUGLAS BLVD 1234 S HARDING AVE 1511 S KEELER AVE 3921 W ROOSEVELT RD 4257 W ROOSEVELT RD 4257 W ROOSEVELT RD 4257 W ROOSEVELT RD 4258 KARLOV AVE 1235 S KARLOV AVE 1240 S KIRBOURN AVE 1254 S KEELER AVE 1219 S KARLOV AVE 1254 S KEELER AVE 1219 S KARLOV AVE 1217 S TROY ST 4709 W HARRISON ST 4708 W FLOURNOY ST 1604 S PULASKI RD 3853 W FLOURNOY ST 1225 S AVE 1245 S INDEPENDENCE BLVD 1211 S PULASKI RD 1847 S HARDING AVE 1555 S CHRISTIANA AVE 1256 S ALBANY AVE 1530 S KEDZIE AVE 1316 W 15TH PL 1310 S HARDING AVE 1545 S KILDARE AVE 1546 S CHRISTIANA AVE 1941 S CENTRAL PARK AVE 1943 S KEDZIE AVE | Owned by City | RT-4 RT-4 RT-4 RT-4 RT-4 RT-4 RT-4 RT-4 | 24 NORTH LAWNDALE 24 NORTH LAWNDALE 24 RAST GARFIELD PARK 24 NORTH LAWNDALE | Verified Verified Verified Verified Verified Verified Verified Partially Verified Verified Unverified | 5/28/1998 - 11/14/1989 - 11/12/12001 - 3/31/1977 9/22/2000 - 11/9/1989 |
| 16-22-213-016-0000 16-13-104-020-0000 16-23-306-004-0000 16-23-306-004-0000 16-23-120-007-0000 16-23-120-007-0000 16-23-101-003-00000 16-23-101-003-00000 16-13-101-003-00000 16-13-413-006-0000 16-15-413-006-0000 16-15-413-006-0000 16-15-413-006-0000 16-15-413-006-0000 16-15-413-006-0000 16-22-109-003-00000 16-22-109-003-00000 16-23-100-000000 16-15-300-0016-00000 16-15-300-0016-00000 16-15-300-00000 16-15-300-00000 16-23-107-00000 16-23-107-00000 16-23-107-00000 16-23-107-00000 16-23-107-00000 16-23-107-00000 16-23-107-00000 16-23-107-00000 16-23-107-00000 16-23-107-00000 16-23-107-00000 16-23-107-00000 16-23-107-00000 16-23-107-00000 16-23-107-00000 16-23-107-00000 16-23-107-00000 16-23-107-00000 16-23-107-00000 16-23-107-00000 16-23-107-00000 16-23-107-00000 16-23-128-00000 16-23-128-00000 16-23-128-00000 16-23-128-000000 16-23-128-000000 16-23-128-00000000000000000000000000000000000 | 3544 W DOUGLAS BLVD 1338 S KARLOV AVE 1318 S KARLOV AVE 3412 W FLOURNOY ST 1216 S LAWNDALE AVE 1611 S LAWNDALE AVE 1611 S LAWNDALE AVE 1611 S LAWNDALE AVE 1611 S LAWNDALE AVE 1637 W DOUGLAS BLVD 1234 S HARDING AVE 1511 S KEELER AVE 1921 W ROOSEVELT RD 3551 W LEXINGTON ST 720 S KARLOV AVE 733 S KARLOV AVE 1249 S KARLOV AVE 1254 S KEELER AVE 1219 S KARLOV AVE 1275 TROY ST 4708 W FLOURNOY ST 1604 S PULASKI RD 1847 S HARDING AVE 1255 S KEELER AVE 1215 S TROY ST 4708 W FLOURNOY ST 1604 S PULASKI RD 1847 S HARDING AVE 1255 S CHRISTIANA AVE 1256 S ALBANY AVE 1255 S CHRISTIANA AVE 1256 S ALBANY AVE 1330 S KEDZIE AVE 1316 W 15TH PL 1300 S HARDING AVE 1541 S KILDARE AVE 1541 S KILDARE AVE 1541 S KILDARE AVE 1545 S KILDARE AVE 1546 S CHRISTIANA AVE 1957 S CHRISTIANA AVE 1957 S CHRISTIANA AVE 1957 S CHRISTIANA AVE 1957 S CHRISTIANA AVE 1933 S KEDZIE AVE 3021 W CULLERTON ST | Owned by City | RT-4 RT-4 RT-4 RT-4 RT-4 RT-4 RT-4 RT-3 RT-4 RT-4 RT-4 RT-4 RT-4 RT-5 M1-2 RT-4 RT-4 RT-4 RT-5 RT-4 RT-6 RT-7 RT-4 RT-7 RT-7 RT-7 RT-7 RT-7 RT-7 RT-7 RT-7 | 24 NORTH LAWNDALE 24 NORTH LAWNDALE 24 RAST GARFIELD PARK 24 NORTH LAWNDALE 24 RAST GARFIELD PARK 24 WEST GARFIELD PARK 24 WEST GARFIELD PARK 24 WEST GARFIELD PARK 24 NORTH LAWNDALE 25 NORTH LAWNDALE 26 NORTH LAWNDALE 26 NORTH LAWNDALE 27 NORTH LAWNDALE 27 NORTH LAWNDALE 28 NORTH LAWNDALE 29 NORTH LAWNDALE 24 NORTH LAWNDALE 25 NORTH LAWNDALE 26 NORTH LAWNDALE 26 NORTH LAWNDALE 27 NORTH LAWNDALE 27 NORTH L | Verified Verified Verified Verified Verified Verified Verified Partially Verified Verified Unverified | 5/28/1998 - 11/14/1989 - 11/12/12001 - 3/31/1977 9/22/2000 - 11/9/1989 |
| 16-22-213-016-0000 16-13-104-020-0000 16-23-306-004-0000 16-23-306-004-0000 16-23-120-007-0000 16-23-120-007-0000 16-23-22-27-006-0000 16-23-202-045-0000 16-13-413-006-0000 16-15-413-006-0000 16-15-413-006-0000 16-15-413-006-0000 16-15-413-006-0000 16-15-413-006-0000 16-15-413-006-0000 16-15-413-006-0000 16-15-30-016-0000 16-15-30-016-0000 16-15-30-016-0000 16-15-30-016-0000 16-15-30-016-0000 16-15-30-016-0000 16-15-30-016-0000 16-23-107-00000 16-23-107-0000 16-23-107-017-0000 16-23-107-017-0000 16-23-107-017-0000 16-23-107-017-0000 16-23-107-017-0000 16-23-107-017-0000 16-23-107-017-0000 16-23-107-017-0000 16-23-107-017-0000 16-23-107-017-0000 16-23-107-017-0000 16-23-107-017-0000 16-23-13-01-01000 16-23-13-01-01000 16-23-13-01-01000 16-23-13-01-01000 16-23-128-034-0000 16-23-128-034-0000 16-23-128-034-0000 16-23-128-034-0000 16-23-128-034-0000 16-23-33-7-042-0000 16-23-33-7-042-0000 16-23-33-7-042-0000 16-23-33-7-042-0000 16-23-33-7-042-00000 16-23-33-0000 16-23-33-0000 16-23-30-0000 16-23-30-0000 | 3544 W DOUGLAS BLVD 1338 S KARLOV AVE 3412 W FLOURNOY ST 1216 S LAWNDALE AVE 1611 S LAWNDALE AVE 1611 S LAWNDALE AVE 1637 W DOUGLAS BLVD 1234 S HARDING AVE 1511 S KEELER AVE 3921 W ROOSEVELT RD 4257 W ROOSEVELT RD 4257 W ROOSEVELT RD 4257 W ROOSEVELT RD 4258 KARLOV AVE 1235 S KARLOV AVE 1240 S KIRBOURN AVE 1254 S KEELER AVE 1219 S KARLOV AVE 1254 S KEELER AVE 1219 S KARLOV AVE 1217 S TROY ST 4709 W HARRISON ST 4708 W FLOURNOY ST 1604 S PULASKI RD 3853 W FLOURNOY ST 1225 S AVE 1245 S INDEPENDENCE BLVD 1211 S PULASKI RD 1847 S HARDING AVE 1555 S CHRISTIANA AVE 1256 S ALBANY AVE 1530 S KEDZIE AVE 1316 W 15TH PL 1310 S HARDING AVE 1545 S KILDARE AVE 1546 S CHRISTIANA AVE 1941 S CENTRAL PARK AVE 1943 S KEDZIE AVE | Owned by City | RT-4 RT-4 RT-4 RT-4 RT-4 RT-4 RT-4 RT-4 | 24 NORTH LAWNDALE 24 NORTH LAWNDALE 24 RAST GARFIELD PARK 24 NORTH LAWNDALE | Verified Verified Verified Verified Verified Verified Verified Partially Verified Verified Unverified | 5/28/1998 - 11/14/1989 - 11/12/12001 - 3/31/1977 9/22/2000 - 11/9/1989 |

8/8/2017

| 16-24-305-019-0000 | 1919 S ALBANY AVE | Owned by City - | RT-4 | 24 SOUTH LAWNDALE | Verified | 2/20/1998 - |
|------------------------------------------------------------------------------------------------------------|------------------------------------------------------------------------------------------------------------|---------------------------------------------------------------------------------|------------------------------|-------------------------------------------------------------------------|----------------------------------------------------------------------------------------------|--------------|
| 16-23-422-025-0000 | 1908 S KEDZIE AVE | Owned by City - | B3-2 | 24 NORTH LAWNDALE | Unverified - | - |
| 16-23-410-014-0000 | 3400 W OGDEN AVE | Owned by City - | C1-2 | 24 NORTH LAWNDALE | Unverified - | - |
| 16-23-406-023-0000 | 1620 S SAWYER AVE | Owned by City - | RT-4 | 24 NORTH LAWNDALE | Unverified - | = |
| 16-23-226-019-0000 16-23-303-003-0000 | 1551 S HOMAN AVE 1607 S AVERS AVE | Owned by City - | RT-4 RT-4 | 24 NORTH LAWNDALE 24 NORTH LAWNDALE | Unverified - Unverified - | - |
| 16-23-104-019-0000 | 1214 S LAWNDALE AVE | Owned by City - Owned by City - | B3-2 | 24 NORTH LAWNDALE | Unverified - | |
| 16-23-105-016-0000 | 1241 S LAWNDALE AVE | Owned by City - | RT-4 | 24 NORTH LAWNDALE | Unverified - | = |
| 16-23-306-001-0000 | 1601 S LAWNDALE AVE | Owned by City - | B3-2 | 24 NORTH LAWNDALE | Unverified - | - |
| 16-24-101-041-0000 | 1254 S ALBANY AVE | Owned by City - | RM-5 | 24 NORTH LAWNDALE | Unverified - | - |
| 16-14-307-029-0000 | 719 S INDEPENDENCE BLVD | Owned by City - | RM-5 | 24 EAST GARFIELD PARK | Verified | 12/24/1975 - |
| 16-23-214-023-0000 | 1432 S DRAKE AVE | Owned by City - | RT-4 | 24 NORTH LAWNDALE | Unverified - | = |
| 16-24-103-002-0000 | 1303 S TROY ST | Owned by City - | RM-5 | 24 NORTH LAWNDALE | Unverified - | - |
| 16-23-403-029-0000 | 1624 S HOMAN AVE 3955 W POLK ST | Owned by City - | RT-4 | 24 NORTH LAWNDALE | Unverified - Verified | 1/29/1999 - |
| 16-14-313-003-0000 16-15-411-001-0000 | 4127 W FIFTH AVE | Owned by City - Owned by City - | C1-2 RT-4 | 24 WEST GARFIELD PARK 24 WEST GARFIELD PARK | Verified | 11/15/2012 - |
| 16-23-219-033-0000 | 1448 S SPAULDING AVE | Owned by City - | RT-4 | 24 NORTH LAWNDALE | Partially Verified - | - |
| 16-24-104-011-0000 | 3148 W 15TH ST | Owned by City - | B3-2 | 24 NORTH LAWNDALE | Partially Verified - | - |
| 16-23-218-004-0000 | 3351 W DOUGLAS BLVD | Owned by City - | RT-4 | 24 NORTH LAWNDALE | Partially Verified - | - |
| 16-24-103-021-0000 | 1312 S ALBANY AVE | Owned by City - | RM-5 | 24 NORTH LAWNDALE | Partially Verified - | - |
| 16-23-205-025-0000 | 1251 S CHRISTIANA AVE | Owned by City - | RT-4 | 24 NORTH LAWNDALE | Partially Verified - | - |
| 16-24-101-020-0000 | 1239 S TROY ST | Owned by City - | RM-5 | 24 NORTH LAWNDALE | Verified | 3/6/1986 - |
| 16-24-101-015-0000 | 1227 S TROY ST | Owned by City - | RM-5 | 24 NORTH LAWNDALE | Verified | 11/13/1974 - |
| 16-23-415-065-0000 | 1928 S DRAKE AVE | Owned by City - | RT-4 RT-4 | 24 NORTH LAWNDALE | Partially Verified - Partially Verified - | - |
| 16-23-420-039-0000 16-14-307-004-0000 | 1948 S SPAULDING AVE 719 S INDEPENDENCE BLVD | Owned by City - Owned by City - | RM-5 | 24 NORTH LAWNDALE 24 EAST GARFIELD PARK | Partially Verified - Verified | 12/24/1975 - |
| 16-24-301-057-0000 | 1875 S KEDZIE AVE | Owned by City - | B3-2 | 24 NORTH LAWNDALE | Partially Verified - | - |
| 16-23-414-012-0000 | 1825 S SAWYER AVE | Owned by City - | RT-4 | 24 NORTH LAWNDALE | Partially Verified - | - |
| 16-23-406-016-0000 | 1639 S SPAULDING AVE | Owned by City - | RT-4 | 24 NORTH LAWNDALE | Partially Verified - | - |
| 16-23-217-024-0000 | 1442 S HOMAN AVE | Owned by City - | RT-4 | 24 NORTH LAWNDALE | Verified | 1/14/2002 - |
| 16-13-325-032-0000 | 1136 S ALBANY AVE | Owned by City - | RT-4 | 24 NORTH LAWNDALE | Unverified - | - |
| 16-15-400-030-0000 | 4302 W FLOURNOY ST | Owned by City - | RS-3 | 24 WEST GARFIELD PARK | Unverified - | - |
| 16-15-402-001-0000 | 4359 W LEXINGTON ST | Owned by City - | RS-3 | 24 WEST GARFIELD PARK | Unverified - | - |
| 16-15-407-007-0000 | 4041 W HARRISON ST 3354 W POLK ST | Owned by City - | RT-4 | 24 WEST GARFIELD PARK | Unverified - Verified | 8/20/2009 - |
| 16-14-410-037-0000 16-13-308-007-0000 | 751 S KEDZIE AVE | Owned by City - Owned by City - | PD 535 RT-4 | 24 EAST GARFIELD PARK 24 EAST GARFIELD PARK | Unverified - | 8/20/2009 - |
| 16-15-412-048-0000 | 716 S PULASKI RD | Owned by City - | B3-2 | 24 WEST GARFIELD PARK | Unverified - | - - |
| 16-22-109-006-0000 | 1415 S KILBOURN AVE | Owned by City - | RT-4 | 24 NORTH LAWNDALE | Unverified - | - |
| 16-15-415-003-0000 | 4325 W FIFTH AVE | Owned by City - | PD 1351 | 24 NORTH LAWNDALE | Unverified - | - |
| 16-14-327-031-0000 | 1138 S INDEPENDENCE BLVD | Owned by City - | RT-4 | 24 NORTH LAWNDALE | Unverified - | - |
| 16-14-328-052-0000 | 3634 W ROOSEVELT RD | Owned by City - | C1-2 | 24 NORTH LAWNDALE | Unverified - | - |
| 16-14-328-053-0000 | 3632 W ROOSEVELT RD | Owned by City - | C1-2 | 24 NORTH LAWNDALE | Unverified - | - |
| 16-24-102-008-0000 16-22-110-014-0000 | 1319 S KEDZIE AVE 1441 S KENNETH AVE | Owned by City - Owned by City - | B3-3 RT-4 | 24 NORTH LAWNDALE 24 NORTH LAWNDALE | Unverified - Unverified - | - |
| 16-22-110-039-0000 | 1442 S KOSTNER AVE | Owned by City - | RT-4 | 24 NORTH LAWNDALE | Unverified - | - |
| 16-22-115-031-0000 | 1536 S KILBOURN AVE | Owned by City - | RT-4 | 24 NORTH LAWNDALE | Unverified - | - |
| 16-22-412-037-0000 | 1840 S KOMENSKY AVE | Owned by City - | RT-4 | 24 NORTH LAWNDALE | Unverified - | - |
| 16-22-413-034-0000 | 1830 S PULASKI RD | Owned by City - | C1-2 | 24 NORTH LAWNDALE | Unverified - | - |
| 16-15-312-009-0000 | 4741 W ARTHINGTON ST | Owned by City - | M1-2 | 24 AUSTIN | Unverified - | 11/18/1992 - |
| 16-22-209-035-0000 16-14-323-012-0000 | 4308 W 14TH ST 3945 W FILLMORE ST | Owned by City - Owned by City - | RT-4 RT-4 | 24 NORTH LAWNDALE 24 NORTH LAWNDALE | Verified Unverified - | 11/18/1992 - |
| 16-14-406-023-0000 | 3303 W FLOURNOY ST | Owned by City - | RT-4 | 24 EAST GARFIELD PARK | Unverified - | - |
| 16-22-213-027-0000 | 1331 S KEDVALE AVE | Owned by City - | RT-4 | 24 NORTH LAWNDALE | Verified | 1/3/2002 - |
| 16-24-311-018-0000 | 2130 S ALBANY AVE | Owned by City - | M1-2 | 24 SOUTH LAWNDALE | Unverified - | = |
| 16-24-105-029-0000 | 1502 S ALBANY AVE | Owned by City - | RM-5 | 24 NORTH LAWNDALE | Unverified - | - |
| 16-22-219-011-0000 | 1429 S KEELER AVE | Owned by City - | RT-4 | 24 NORTH LAWNDALE | Verified | 7/17/2003 - |
| 16-14-427-038-0000 16-14-500-029-0000 | 3406 W ROOSEVELT RD 3407 W HARRISON ST | Owned by City - | B3-2 M1-3 | 24 NORTH LAWNDALE 24 EAST GARFIELD PARK | Unverified - Unverified - | = |
| 16-23-210-012-0000 | 1300 S CHRISTIANA AVE | Owned by City - Owned by City Y | RT-4 | 24 NORTH LAWNDALE | Partially Verified - | - - |
| 16-22-220-005-0000 | 1411 S KEDVALE AVE | Owned by City - | RT-4 | 24 NORTH LAWNDALE | Unverified - | - |
| 16-22-220-006-0000 | 1413 S KEDVALE AVE | Owned by City - | RT-4 | 24 NORTH LAWNDALE | Unverified - | - |
| 16-14-426-015-0000 | 3515 W GRENSHAW ST | Owned by City - | PD 793 | 24 NORTH LAWNDALE | Unverified - | - |
| 16-23-229-020-0000 | 1553 S SAWYER AVE | Owned by City - | RT-4 | 24 NORTH LAWNDALE | Unverified - | - |
| 16-23-326-021-0000 | 2134 S MILLARD AVE | Owned by City - | RT-4 | 24 NORTH LAWNDALE | Unverified - | - |
| 16-24-311-012-0000 | 2116 S ALBANY AVE | Owned by City - | M1-2 RT-4 | 24 SOUTH LAWNDALE | Unverified - | - |
| 16-23-320-019-0000 16-23-420-041-0000 | 1957 S AVERS AVE 1952 S SPAULDING AVE | Owned by City - Owned by City - | RT-4 | 24 NORTH LAWNDALE 24 NORTH LAWNDALE | Unverified - Unverified - | - |
| 16-23-327-041-0000 | 1910 S CENTRAL PARK AVE | Owned by City - | C1-2 | 24 NORTH LAWNDALE | Unverified - | - - |
| 16-23-417-016-0000 | 1949 S ST LOUIS AVE | Owned by City - | RT-4 | 24 NORTH LAWNDALE | Unverified - | - |
| 16-23-422-036-0000 | 1950 S KEDZIE AVE | Owned by City - | B3-2 | 24 NORTH LAWNDALE | Unverified - | - |
| 16-23-412-021-0000 | 1840 S SPAULDING AVE | Owned by City - | RT-4 | 24 NORTH LAWNDALE | Unverified - | - |
| 16-23-410-013-0000 | 3408 W OGDEN AVE | Owned by City - | C1-2 | 24 NORTH LAWNDALE | Verified | 7/20/1999 - |
| 16-23-309-002-0000 | 1807 S HARDING AVE | Owned by City - | RT-4 | 24 NORTH LAWNDALE | Unverified - | - |
| 16-23-404-053-0000 16-23-404-055-0000 | 3352 W OGDEN AVE 3348 W OGDEN AVE | Owned by City - Owned by City - | C1-2 C1-2 | 24 NORTH LAWNDALE 24 NORTH LAWNDALE | Unverified - Unverified - | - |
| 16-23-226-020-0000 | 1555 S HOMAN AVE | Owned by City - | B3-2 | 24 NORTH LAWNDALE 24 NORTH LAWNDALE | Unverified - | - |
| 16-15-425-005-0000 | 1155 S KOSTNER AVE | Owned by City - | PD 1352 | 24 NORTH LAWNDALE | Unverified - | - |
| 16-15-415-019-0000 | 4346 W GRENSHAW ST | Owned by City - | PD 1352 | 24 NORTH LAWNDALE | Unverified - | - |
| 16-15-416-025-0000 | 4220 W TAYLOR ST | Owned by City - | M1-2 | 24 WEST GARFIELD PARK | Unverified - | = |
| 16-24-104-010-0000 | 1433 S KEDZIE AVE | Owned by City - | B3-2 | 24 NORTH LAWNDALE | Unverified - | - |
| 16-23-220-004-0000 | 3245 W DOUGLAS BLVD | Owned by City - | RT-4 | 24 NORTH LAWNDALE | Unverified - | - |
| 16-23-220-009-0000 | 1419 S SPAULDING AVE | Owned by City - Owned by City - | RT-4 B3-2 | 24 NORTH LAWNDALE 24 NORTH LAWNDALE | Unverified - Unverified - | - |
| 16-23-221-026-0000 16-23-215-019-0000 | 1430 S KEDZIE AVE 1449 S DRAKE AVE | Owned by City - | RT-4 | 24 NORTH LAWNDALE | Unverified - | - |
| 16-14-426-006-0000 | 3559 W GRENSHAW ST | Owned by City - | RT-4 | 24 NORTH LAWNDALE | Verified | 1/27/1976 - |
| 16-22-215-025-0000 | 1314 S PULASKI RD | Owned by City - | C1-2 | 24 NORTH LAWNDALE | Verified | 3/14/2006 - |
| 16-23-228-034-0000 | 1532 S SAWYER AVE | Owned by City - | RT-4 | 24 NORTH LAWNDALE | Partially Verified - | - |
| 16-23-229-001-0000 | 1503 S SAWYER AVE | Owned by City - | RT-4 | 24 NORTH LAWNDALE | Partially Verified - | - |
| 16-24-104-019-0000 16-23-218-003-0000 | 3122 W 15TH ST 3353 W DOUGLAS BLVD | Owned by City - Owned by City - | RM-5 RT-4 | 24 NORTH LAWNDALE 24 NORTH LAWNDALE | Partially Verified - Partially Verified - | - |
| 16-24-100-026-0000 | 1255 S KEDZIE AVE | Owned by City - | B3-3 | 24 NORTH LAWNDALE | Partially Verified - | - |
| 16-23-416-078-0000 | 3508 W CERMAK RD | Owned by City - | C1-2 | 24 NORTH LAWNDALE | Verified | 3/1/1978 - |
| 16-24-304-001-0000 | 1903 S TROY ST | Owned by City - | RT-4 | 24 NORTH LAWNDALE | Verified | 11/22/1977 - |
| 16-23-105-034-0000 | 1246 S MILLARD AVE | Owned by City - | RT-4 | 24 NORTH LAWNDALE | Unverified - | - |
| 16-24-309-002-0000 | | Owned by City - | RT-4 | 24 SOUTH LAWNDALE | Partially Verified - | - |
| | 2003 S ALBANY AVE | | DT 1 | | | |
| 16-23-318-026-0000 | 1900 S SPRINGFIELD AVE | Owned by City - | RT-4 | 24 NORTH LAWNDALE | Partially Verified - | = |
| 16-23-318-026-0000 16-23-416-086-0000 | 1900 S SPRINGFIELD AVE 3500 W CERMAK RD | Owned by City - Owned by City - | RT-4 C1-2 RT-4 | 24 NORTH LAWNDALE | Partially Verified - | - - - |
| 16-23-318-026-0000 | 1900 S SPRINGFIELD AVE | Owned by City - Owned by City - | C1-2 | | Partially Verified - | - - - |
| 16-23-318-026-0000 16-23-416-086-0000 16-23-400-080-0000 16-23-409-026-0000 16-23-406-006-0000 | 1900 S SPRINGFIELD AVE 3500 W CERMAK RD 1832 S DRAKE AVE 3442 W OGDEN AVE 1615 S SPAULDING AVE | Owned by City - | C1-2 RT-4 C1-2 RT-4 | 24 NORTH LAWNDALE 24 NORTH LAWNDALE 24 NORTH LAWNDALE 24 NORTH LAWNDALE | Partially Verified - Partially Verified - Partially Verified - Partially Verified - | |
| 16-23-318-026-0000 16-23-416-086-0000 16-23-400-080-0000 16-23-409-026-0000 | 1900 S SPRINGFIELD AVE 3500 W CERMAK RD 1832 S DRAKE AVE 3442 W OGDEN AVE | Owned by City - Owned by City - Owned by City - Owned by City - | C1-2 RT-4 C1-2 | 24 NORTH LAWNDALE 24 NORTH LAWNDALE 24 NORTH LAWNDALE | Partially Verified - Partially Verified - Partially Verified - | 11/18/1991 - |

| 16-13-312-020-0000 | 3117 W POLK ST | Owned by City - | RT-4 | 24 EAST GARFIELD PARK | Unverified | - |
|------------------------------------------|------------------------------------------------------|------------------------------------|--------------------|-----------------------------------------|------------------------------------------|----------------------------|
| 16-13-325-017-0000 | 1143 S TROY ST | Owned by City - | B3-3 | 24 NORTH LAWNDALE | Unverified | - |
| 16-22-211-032-0000 16-22-212-033-0000 | 1326 S KEELER AVE 1322 S KEDVALE AVE | Owned by City - Owned by City - | RT-4 RT-4 | 24 NORTH LAWNDALE 24 NORTH LAWNDALE | Unverified Unverified | |
| 16-14-326-037-0000 | 3912 W ROOSEVELT RD | Owned by City - | C1-2 | 24 NORTH LAWNDALE | Unverified | |
| 16-23-303-001-0000 | 1601 S AVERS AVE | Owned by City - | B3-2 | 24 NORTH LAWNDALE | Verified | 12/31/1984 - |
| 16-13-308-020-0000 | 3121 W LEXINGTON ST | Owned by City - | RT-4 | 24 EAST GARFIELD PARK | Unverified | - |
| 16-22-109-002-0000 | 1405 S KILBOURN AVE | Owned by City - | RT-4 | 24 NORTH LAWNDALE 24 NORTH LAWNDALE | Unverified Unverified | - |
| 16-22-109-019-0000 16-15-415-013-0000 | 1451 S KILBOURN AVE 1121 S KOSTNER AVE | Owned by City - Owned by City - | RT-4 PD 1352 | 24 NORTH LAWNDALE 24 NORTH LAWNDALE | Unverified | |
| 16-14-310-039-0000 | 746 S INDEPENDENCE BLVD | Owned by City - | RM-5 | 24 WEST GARFIELD PARK | Unverified | - |
| 16-22-110-009-0000 | 1423 S KENNETH AVE | Owned by City - | RT-4 | 24 NORTH LAWNDALE | Unverified | |
| 16-22-110-013-0000 | 1439 S KENNETH AVE | Owned by City - | RT-4 | 24 NORTH LAWNDALE | Unverified | - |
| 16-15-300-007-0000 16-22-413-035-0000 | 4737 W HARRISON ST 1834 S PULASKI RD | Owned by City - Owned by City - | M1-2 C1-2 | 24 AUSTIN 24 NORTH LAWNDALE | Unverified Unverified | |
| 16-15-310-038-0000 | 4714 W ARTHINGTON ST | Owned by City - | M1-2 | 24 AUSTIN | Unverified | - |
| 16-22-206-026-0000 | 1234 S KOMENSKY AVE | Owned by City - | RT-4 | 24 NORTH LAWNDALE | Unverified | - |
| 16-14-305-023-0000 | 717 S PULASKI RD | Owned by City - | B3-2 | 24 WEST GARFIELD PARK | Unverified | - |
| 16-22-200-025-0000 | 1255 S KOSTNER AVE | Owned by City - | RT-4 | 24 NORTH LAWNDALE | Unverified | - |
| 16-15-325-004-0000 16-14-401-039-0000 | 4458 W FILLMORE ST 3451 W HARRISON ST | Owned by City - Owned by City - | M2-3 M1-3 | 24 NORTH LAWNDALE 24 EAST GARFIELD PARK | Unverified Verified | 2/12/2019 - |
| 16-24-303-001-0000 | 1901 S KEDZIE AVE | Owned by City - | B3-2 | 24 NORTH LAWNDALE | Unverified | |
| 16-24-106-003-0000 | 1549 S KEDZIE AVE | Owned by City - | B3-2 | 24 NORTH LAWNDALE | Unverified | |
| 16-23-227-005-0000 | 1515 S CHRISTIANA AVE | Owned by City - | RT-4 | 24 NORTH LAWNDALE | Unverified | |
| 16-23-219-032-0000 16-24-105-017-0000 | 1446 S SPAULDING AVE 3121 W 15TH ST | Owned by City - | RT-4 RM-5 | 24 NORTH LAWNDALE 24 NORTH LAWNDALE | Unverified Verified | 12/29/1999 - |
| 16-14-403-039-0000 | 3200 W FLOURNOY ST | Owned by City - Owned by City - | B3-2 | 24 EAST GARFIELD PARK | Verified | 6/30/1971 - |
| 16-22-225-023-0000 | 1516 S TRIPP AVE | Owned by City - | RT-4 | 24 NORTH LAWNDALE | Unverified | |
| 16-22-227-032-0000 | 1538 S KEDVALE AVE | Owned by City - | RT-4 | 24 NORTH LAWNDALE | Unverified | |
| 16-14-426-024-0000 | 3544 W ROOSEVELT RD | Owned by City - | M1-1 | 24 NORTH LAWNDALE | Unverified | - |
| 16-15-427-028-0000 16-23-317-010-0000 | 4142 W ROOSEVELT RD 2123 S PULASKI RD | Owned by City - | C1-2 B3-2 | 24 NORTH LAWNDALE 24 NORTH LAWNDALE | Unverified Verified | 3/12/2012 - |
| 16-23-424-011-0000 | 2127 S TRUMBULL AVE | Owned by City - Owned by City - | RT-4 | 24 SOUTH LAWNDALE | Unverified | 3/12/2012 - |
| 16-23-418-047-0000 | 1934 S HOMAN AVE | Owned by City - | RT-4 | 24 NORTH LAWNDALE | Unverified | _ |
| 16-24-309-001-0000 | 2001 S ALBANY AVE | Owned by City - | RT-4 | 24 SOUTH LAWNDALE | Verified | 1/14/2002 - |
| 16-24-305-018-0000 | 1915 S ALBANY AVE | Owned by City - | RT-4 | 24 SOUTH LAWNDALE | Verified | 6/10/1997 - |
| 16-23-310-043-0000 | 3846 W 19TH ST 1858 S KEDZIE AVE | Owned by City - | RT-4 B3-2 | 24 NORTH LAWNDALE | Unverified | - |
| 16-23-414-042-0000 16-23-410-009-0000 | 3418 W OGDEN AVE | Owned by City - Owned by City - | C1-2 | 24 NORTH LAWNDALE 24 NORTH LAWNDALE | Unverified Unverified | |
| 16-23-410-002-0000 | 1819 S TRUMBULL AVE | Owned by City - | RT-4 | 24 NORTH LAWNDALE | Unverified | - |
| 16-23-404-056-0000 | 3344 W OGDEN AVE | Owned by City - | C1-2 | 24 NORTH LAWNDALE | Unverified | |
| 16-23-409-011-0000 | 1804 S TRUMBULL AVE | Owned by City - | RT-4 | 24 NORTH LAWNDALE | Verified | 11/21/1985 - |
| 16-23-404-049-0000 | 1660 S CHRISTIANA AVE | Owned by City - | RT-4 | 24 NORTH LAWNDALE | Unverified | - |
| 16-23-404-008-0000 16-23-404-030-0000 | 1621 S HOMAN AVE 1608 S CHRISTIANA AVE | Owned by City - Owned by City - | RT-4 RT-4 | 24 NORTH LAWNDALE 24 NORTH LAWNDALE | Unverified Unverified | |
| 16-14-422-008-0000 | 3533 W FILLMORE ST | Owned by City - | M1-2 | 24 NORTH LAWNDALE | Unverified | - |
| 16-15-424-019-0000 | 4054 W GRENSHAW ST | Owned by City - | RT-4 | 24 NORTH LAWNDALE | Unverified | |
| 16-15-425-004-0000 | 1153 S KOSTNER AVE | Owned by City - | PD 1352 | 24 NORTH LAWNDALE | Unverified | - |
| 16-15-425-012-0000 16-15-415-021-0000 | 4332 W ROOSEVELT RD 4346 W GRENSHAW ST | Owned by City - Owned by City - | PD 1352 PD 1352 | 24 NORTH LAWNDALE 24 NORTH LAWNDALE | Unverified Unverified | |
| 16-15-417-027-0000 | 4142 W TAYLOR ST | Owned by City - | M1-1 | 24 WEST GARFIELD PARK | Unverified | |
| 16-24-103-025-0000 | 1322 S ALBANY AVE | Owned by City - | RM-5 | 24 NORTH LAWNDALE | Unverified | - |
| 16-23-300-018-0000 | 1645 S PULASKI RD | Owned by City - | C1-2 | 24 NORTH LAWNDALE | Unverified | |
| 16-23-223-021-0000 | 1557 S DRAKE AVE | Owned by City - | B3-2 | 24 NORTH LAWNDALE | Unverified | - |
| 16-24-301-006-0000 16-23-305-021-0000 | 3157 W OGDEN AVE 1659 S RIDGEWAY AVE | Owned by City - Owned by City - | B3-2 RT-4 | 24 NORTH LAWNDALE 24 NORTH LAWNDALE | Unverified Unverified | |
| 16-24-101-022-0000 | 1245 S TROY ST | Owned by City - | RM-5 | 24 NORTH LAWNDALE | Verified | 3/15/1990 - |
| 16-23-213-003-0000 | 1311 S SAWYER AVE | Owned by City - | RT-4 | 24 NORTH LAWNDALE | Unverified | |
| 16-23-117-020-0000 | 1459 S AVERS AVE | Owned by City - | RT-4 | 24 NORTH LAWNDALE | Unverified | |
| 16-23-214-022-0000 | 1428 S DRAKE AVE | Owned by City - | RT-4 | 24 NORTH LAWNDALE | Unverified | - |
| 16-23-215-009-0000 16-22-215-001-0000 | 1431 S DRAKE AVE 1301 S KOMENSKY AVE | Owned by City - Owned by City - | RT-4 RT-4 | 24 NORTH LAWNDALE 24 NORTH LAWNDALE | Unverified Verified | 12/15/1978 - |
| 16-23-123-023-0000 | 1516 S SPRINGFIELD AVE | Owned by City - | RT-4 | 24 NORTH LAWNDALE | Verified | 7/6/1976 - |
| 16-23-227-008-0000 | 1521 S CHRISTIANA AVE | Owned by City - | RT-4 | 24 NORTH LAWNDALE | Partially Verified | |
| 16-23-220-028-0000 | 1440 S SAWYER AVE | Owned by City - | RT-4 | 24 NORTH LAWNDALE | Partially Verified | - |
| 16-23-211-029-0000 16-24-101-024-0000 | 3312 W DOUGLAS BLVD 1249 S TROY ST | Owned by City - Owned by City - | RT-4 RM-5 | 24 NORTH LAWNDALE 24 NORTH LAWNDALE | Partially Verified Verified | 4/19/1986 - |
| 16-24-101-019-0000 | 1237 S TROY ST | Owned by City - | RM-5 | 24 NORTH LAWNDALE | Verified | 1/28/1980 - |
| 16-23-104-004-0000 | 1213 S INDEPENDENCE BLVD | Owned by City - | RT-4 | 24 NORTH LAWNDALE | Verified | 6/13/1995 - |
| 16-15-415-001-0000 | 4353 W FIFTH AVE | Owned by City - | PD 1351 | 24 NORTH LAWNDALE | Verified | 8/18/1998 - |
| 16-13-325-043-0000 | 3108 W ROOSEVELT RD | Owned by City - | B3-3 | 24 NORTH LAWNDALE | Partially Verified | 2/28/1969 - |
| 16-23-421-036-0000 16-23-417-038-0000 | 1938 S SAWYER AVE 1920 S TRUMBULL AVE | Owned by City - Owned by City - | RT-4 RT-4 | 24 NORTH LAWNDALE 24 NORTH LAWNDALE | Partially Verified Partially Verified | |
| 16-23-416-049-0000 | 1956 S ST LOUIS AVE | Owned by City - | RT-4 | 24 NORTH LAWNDALE | Partially Verified | |
| 16-23-418-053-0000 | 1952 S HOMAN AVE | Owned by City - | RT-4 | 24 NORTH LAWNDALE | Partially Verified | - |
| 16-23-400-037-0000 | 1837 S CENTRAL PARK AVE | Owned by City - | RT-4 | 24 NORTH LAWNDALE | Partially Verified | - |
| 16-23-400-082-0000 16-23-309-010-0000 | 1836 S DRAKE AVE 1825 S HARDING AVE | Owned by City - Owned by City - | RT-4 RT-4 | 24 NORTH LAWNDALE 24 NORTH LAWNDALE | Partially Verified Partially Verified | |
| 16-23-312-033-0000 | 1816 S RIDGEWAY AVE | Owned by City - | RT-4 | 24 NORTH LAWNDALE | Partially Verified | - |
| 16-23-414-014-0000 | 1829 S SAWYER AVE | Owned by City - | RT-4 | 24 NORTH LAWNDALE | Partially Verified | |
| 16-23-406-015-0000 | 1637 S SPAULDING AVE | Owned by City - | RT-4 | 24 NORTH LAWNDALE | Partially Verified | |
| 16-22-219-006-0000 | 1413 S KEELER AVE | Owned by City - | RT-4 | 24 NORTH LAWNDALE 24 NORTH LAWNDALE | Partially Verified | 4/2/1970 - |
| 16-23-403-025-0000 16-14-422-023-0000 | 1608 S HOMAN AVE 3512 W GRENSHAW ST | Owned by City - Owned by City - | RT-4 RT-4 | 24 NORTH LAWNDALE 24 NORTH LAWNDALE | Partially Verified Verified | 4/19/1972 - 3/22/1991 - |
| 16-13-325-026-0000 | 1120 S ALBANY AVE | Owned by City - | RT-4 | 24 NORTH LAWNDALE | Unverified | ,, |
| 16-23-101-007-0000 | 3907 W ROOSEVELT RD | Owned by City - | B3-2 | 24 NORTH LAWNDALE | Unverified | - |
| 16-14-308-022-0000 | 3652 W LEXINGTON ST | Owned by City - | RT-4 | 24 EAST GARFIELD PARK | Unverified | - |
| 16-14-326-003-0000 16-22-107-025-0000 | 3951 W GRENSHAW ST 1319 S KILBOURN AVE | Owned by City - Owned by City - | C1-2 M2-3 | 24 NORTH LAWNDALE 24 NORTH LAWNDALE | Unverified Verified | 6/3/1999 - |
| 16-22-109-001-0000 | 1403 S KILBOURN AVE | Owned by City - | RT-4 | 24 NORTH LAWNDALE | Unverified | |
| 16-22-109-020-0000 | 1453 S KILBOURN AVE | Owned by City - | RT-4 | 24 NORTH LAWNDALE | Unverified | - |
| 16-15-414-004-0000 | 809 S KARLOV AVE | Owned by City - | RS-3 | 24 WEST GARFIELD PARK | Unverified | - |
| 16-22-213-011-0000 | 1326 S KARLOV AVE | Owned by City - | RT-4 | 24 NORTH LAWNDALE | Unverified | - |
| 16-14-328-002-0000 16-14-328-003-0000 | 1139 S INDEPENDENCE BLVD 1141 S INDEPENDENCE BLVD | Owned by City - Owned by City - | RT-4 RT-4 | 24 NORTH LAWNDALE 24 NORTH LAWNDALE | Unverified Unverified | |
| 16-23-212-011-0000 | 1327 S SPAULDING AVE | Owned by City - | RT-4 | 24 NORTH LAWNDALE | Unverified | - |
| 16-24-100-024-0000 | 1251 S KEDZIE AVE | Owned by City - | B3-3 | 24 NORTH LAWNDALE | Unverified | - |
| 16-24-100-011-0000 | 1219 S KEDZIE AVE | Owned by City - | B3-3 | 24 NORTH LAWNDALE | Unverified | - |
| 16-22-110-015-0000 | 1443 S KENNETH AVE | Owned by City - | RT-4 M1-2 | 24 NORTH LAWNDALE 24 AUSTIN | Unverified Unverified | - |
| 16-15-300-038-0000 16-22-116-011-0000 | 608 S KILPATRICK AVE 1527 S KILBOURN AVE | Owned by City - Owned by City - | RT-4 | 24 NORTH LAWNDALE | Unverified | |
| | | , | | | | |

| 46 22 206 020 0000 | 4353 C KARLOV AVE | Ownered by City | DT 4 | 24 NORTH ANADALE | Manifilad | 2/40/4004 |
|------------------------------------------|-----------------------------------------------|------------------------------------|--------------|--------------------------------------------|------------------------------------------|----------------------------|
| 16-22-206-020-0000 16-23-100-004-0000 | 1253 S KARLOV AVE 3949 W ROOSEVELT RD | Owned by City - Owned by City - | RT-4 B3-2 | 24 NORTH LAWNDALE 24 NORTH LAWNDALE | Verified Unverified | 3/19/1991 - |
| 16-15-117-015-0000 | 4634 W VAN BUREN ST | Owned by City - Owned by City - | M1-2 | 24 AUSTIN | Unverified | |
| 16-15-117-022-0000 | 4616 W VAN BUREN ST | Owned by City - | M1-2 | 24 AUSTIN | Unverified | _ |
| 16-14-404-021-0000 | 3517 W FLOURNOY ST | Owned by City - | RT-4 | 24 EAST GARFIELD PARK | Unverified | _ |
| 16-22-200-024-0000 | 1253 S KOSTNER AVE | Owned by City - | RT-4 | 24 NORTH LAWNDALE | Unverified | |
| 16-22-200-026-0000 | 1259 S KOSTNER AVE | Owned by City - | RT-4 | 24 NORTH LAWNDALE | Unverified | |
| 20-07-404-043-0000 | 3451 W HARRISON ST | Owned by City - | M1-3 | 24 EAST GARFIELD PARK | Verified | 2/12/2019 - |
| 16-23-113-001-0000 | 1303 S MILLARD AVE | Owned by City - | RT-4 | 24 NORTH LAWNDALE | Partially Verified | 2/9/1976 - |
| 16-24-106-011-0000 16-22-404-019-0000 | 3147 W 15TH PL 1631 S KEELER AVE | Owned by City - | RM-5 RS-3 | 24 NORTH LAWNDALE 24 NORTH LAWNDALE | Unverified Verified | 1/23/2006 - |
| 16-22-404-019-0000 | 1554 S KOLIN AVE | Owned by City - Owned by City - | RT-4 | 24 NORTH LAWNDALE 24 NORTH LAWNDALE | Unverified | 1/23/2006 - |
| 16-22-224-014-0000 | 1543 S KOLIN AVE | Owned by City - | RT-4 | 24 NORTH LAWNDALE | Unverified | _ |
| 16-22-225-006-0000 | 1519 S KILDARE AVE | Owned by City - | RT-4 | 24 NORTH LAWNDALE | Unverified | _ |
| 16-22-219-026-0000 | 1422 S KEDVALE AVE | Owned by City - | RT-4 | 24 NORTH LAWNDALE | Unverified | _ |
| 16-22-219-028-0000 | 1430 S KEDVALE AVE | Owned by City - | RT-4 | 24 NORTH LAWNDALE | Unverified | _ |
| 16-14-426-002-0000 | 1137 S CENTRAL PARK AVE | Owned by City - | RT-4 | 24 NORTH LAWNDALE | Unverified | |
| 16-14-426-014-0000 | 3521 W GRENSHAW ST | Owned by City - | PD 793 | 24 NORTH LAWNDALE | Unverified | |
| 16-14-426-018-0000 | 1136 S ST LOUIS AVE | Owned by City - | PD 793 | 24 NORTH LAWNDALE | Unverified | |
| 16-23-126-033-0000 | 3732 W 16TH ST | Owned by City - | B3-2 | 24 NORTH LAWNDALE | Unverified | |
| 16-23-128-014-0000 | 1539 S LAWNDALE AVE | Owned by City - | RT-4 | 24 NORTH LAWNDALE | Unverified | |
| 16-23-129-038-0000 | 1548 S CENTRAL PARK AVE | Owned by City - | RT-4 | 24 NORTH LAWNDALE | Unverified | |
| 16-23-408-030-0000 | 1828 S ST LOUIS AVE | Owned by City - | RT-4 | 24 NORTH LAWNDALE | Verified | 6/15/1988 - |
| 16-23-425-011-0000 | 2127 S HOMAN AVE | Owned by City - | RT-4 RT-4 | 24 SOUTH LAWNDALE | Unverified | |
| 16-23-416-052-0000 16-23-322-034-0000 | 2102 S ST LOUIS AVE 3748 W OGDEN AVE | Owned by City - Owned by City - | C1-2 | 24 NORTH LAWNDALE 24 NORTH LAWNDALE | Unverified Unverified | |
| 16-23-418-052-0000 | 1950 S HOMAN AVE | Owned by City - | RT-4 | 24 NORTH LAWNDALE | Unverified | |
| 16-24-309-006-0000 | 2021 S ALBANY AVE | Owned by City - | M1-2 | 24 SOUTH LAWNDALE | Unverified | |
| 16-24-309-005-0000 | 2019 S ALBANY AVE | Owned by City - | M1-2 | 24 SOUTH LAWNDALE | Unverified | _ |
| 16-23-320-009-0000 | 1927 S AVERS AVE | Owned by City - | RT-4 | 24 NORTH LAWNDALE | Unverified | _ |
| 16-24-303-014-0000 | 1935 S KEDZIE AVE | Owned by City - | B3-2 | 24 NORTH LAWNDALE | Unverified | |
| 16-24-304-011-0000 | 1923 S TROY ST | Owned by City - | RT-4 | 24 NORTH LAWNDALE | Unverified | |
| 16-24-303-027-0000 | 1916 S TROY ST | Owned by City - | RT-4 | 24 NORTH LAWNDALE | Verified | 2/2/1998 - |
| 16-23-308-038-0000 | 1852 S HARDING AVE | Owned by City - | RT-4 | 24 NORTH LAWNDALE | Unverified | |
| 16-23-408-042-0000 | 3510 W OGDEN AVE | Owned by City - | C1-2 | 24 NORTH LAWNDALE | Unverified | |
| 16-23-408-017-0000 | 1847 S DRAKE AVE | Owned by City - | RT-4 | 24 NORTH LAWNDALE | Unverified | |
| 16-23-308-023-0000 | 1808 S HARDING AVE | Owned by City - | RT-4 | 24 NORTH LAWNDALE | Unverified | |
| 16-23-407-001-0000 | 1601 S SAWYER AVE | Owned by City - | B3-2 | 24 NORTH LAWNDALE | Unverified | |
| 16-23-227-022-0000 | 1557 S CHRISTIANA AVE | Owned by City - | B3-2 | 24 NORTH LAWNDALE | Unverified | |
| 16-14-422-017-0000 | 3534 W GRENSHAW ST | Owned by City - | RT-4 | 24 NORTH LAWNDALE | Unverified | |
| 16-23-303-005-0000 | 1613 S AVERS AVE | Owned by City - | RT-4 RT-4 | 24 NORTH LAWNDALE | Unverified | |
| 16-23-208-002-0000 16-23-114-025-0000 | 1321 S CENTRAL PARK AVE 1418 S HARDING AVE | Owned by City - Owned by City - | RT-4 | 24 NORTH LAWNDALE 24 NORTH LAWNDALE | Unverified Unverified | |
| 16-23-209-032-0000 | 1332 S HOMAN AVE | Owned by City - Owned by City - | RT-4 | 24 NORTH LAWNDALE | Unverified | |
| 16-24-101-023-0000 | 1247 S TROY ST | Owned by City - | RM-5 | 24 NORTH LAWNDALE | Verified | 1/14/2001 - |
| 16-23-201-017-0000 | 1229 S ST LOUIS AVE | Owned by City - | RT-4 | 24 NORTH LAWNDALE | Unverified | |
| 16-23-106-009-0000 | 1215 S MILLARD AVE | Owned by City - | B3-2 | 24 NORTH LAWNDALE | Unverified | |
| 16-24-101-026-0000 | 1257 S TROY ST | Owned by City - | RM-5 | 24 NORTH LAWNDALE | Unverified | |
| 16-24-103-001-0000 | 1301 S TROY ST | Owned by City - | RM-5 | 24 NORTH LAWNDALE | Unverified | |
| 16-24-103-023-0000 | 1318 S ALBANY AVE | Owned by City - | RM-5 | 24 NORTH LAWNDALE | Verified | 10/15/2004 - |
| 16-15-412-005-0000 | 4047 W FIFTH AVE | Owned by City - | RT-4 | 24 WEST GARFIELD PARK | Verified | 11/9/2001 - |
| 16-24-103-029-0000 | 1336 S ALBANY AVE | Owned by City - | RM-5 | 24 NORTH LAWNDALE | Verified | 3/22/1991 - |
| 16-22-106-005-0000 | 1256 S KILBOURN AVE | Owned by City - | M2-3 | 24 NORTH LAWNDALE | Verified | 2/27/2003 - |
| 16-23-227-026-0000 | 1514 S SPAULDING AVE | Owned by City - | RT-4 | 24 NORTH LAWNDALE | Partially Verified | |
| 16-23-221-028-0000 | 1434 S KEDZIE AVE | Owned by City - | B3-2 | 24 NORTH LAWNDALE | Partially Verified | |
| 16-23-221-027-0000 | 1432 S KEDZIE AVE | Owned by City - | B3-2 | 24 NORTH LAWNDALE | | |
| 16-23-220-010-0000 | 1421 S SPAULDING AVE | Owned by City - | RT-4 | 24 NORTH LAWNDALE | Partially Verified | |
| 16-23-219-008-0000 16-24-102-007-0000 | 1419 S CHRISTIANA AVE 1315 S KEDZIE AVE | Owned by City - Owned by City - | RT-4 B3-3 | 24 NORTH LAWNDALE 24 NORTH LAWNDALE | Partially Verified Partially Verified | |
| 16-22-205-043-0000 | 1254 S KARLOV AVE | Owned by City - | RT-4 | 24 NORTH LAWNDALE | Verified | 2/28/1978 - |
| 16-23-410-010-0000 | 3414 W OGDEN AVE | Owned by City - | C1-2 | 24 NORTH LAWNDALE | Verified | 11/5/1996 - |
| 16-22-227-001-0000 | 1501 S KEELER AVE | Owned by City - | RT-4 | 24 NORTH LAWNDALE | Partially Verified | 1/14/1988 - |
| 16-23-422-002-0000 | 1903 S SAWYER AVE | Owned by City - | RT-4 | 24 NORTH LAWNDALE | Partially Verified | |
| 16-23-311-046-0000 | 1858 S HAMLIN AVE | Owned by City - | RT-4 | 24 NORTH LAWNDALE | Partially Verified | |
| 16-14-327-001-0000 | 3861 W GRENSHAW ST | Owned by City - | RT-4 | 24 NORTH LAWNDALE | Partially Verified | 11/8/1973 - |
| 16-23-406-011-0000 | 1627 S SPAULDING AVE | Owned by City - | RT-4 | 24 NORTH LAWNDALE | Partially Verified | |
| 16-24-106-021-0000 | 3146 W 16TH ST | Owned by City - | RM-5 | 24 NORTH LAWNDALE | Partially Verified | |
| 16-23-208-001-0000 | 1315 S CENTRAL PARK AVE | Owned by City - | RT-4 | 24 NORTH LAWNDALE | Verified | 10/15/2004 - |
| 16-13-316-027-0000 | 3101 W ARTHINGTON ST | Owned by City - | RT-4 | 24 EAST GARFIELD PARK | Unverified | |
| 16-23-318-013-0000 | 2101 S HARDING AVE | Owned by City - | RT-4 | 24 NORTH LAWNDALE | Verified | 1/28/2010 - |
| 16-15-410-011-0000 16-22-211-036-0000 | 747 S KEELER AVE 1334 S KEELER AVE | Owned by City - Owned by City - | RS-3 RT-4 | 24 WEST GARFIELD PARK 24 NORTH LAWNDALE | Unverified Unverified | |
| 16-13-308-012-0000 | 3141 W LEXINGTON ST | Owned by City - | RT-4 | 24 EAST GARFIELD PARK | Unverified | |
| 16-22-106-004-0000 | 1318 S KILBOURN AVE | Owned by City - | M3-3 | 24 NORTH LAWNDALE | Verified | 6/3/1999 - |
| 16-22-106-017-0000 | 1318 S KILBOURN AVE | Owned by City - | M3-3 | 24 NORTH LAWNDALE | Verified | 6/3/1999 - |
| 16-22-204-002-0000 | 4153 W ROOSEVELT RD | Owned by City - | C1-2 | 24 NORTH LAWNDALE | Unverified | |
| 16-15-415-002-0000 | 4325 W FIFTH AVE | Owned by City - | PD 1351 | 24 NORTH LAWNDALE | Unverified | |
| 16-14-327-033-0000 | 1144 S INDEPENDENCE BLVD | Owned by City - | RT-4 | 24 NORTH LAWNDALE | Unverified | |
| 16-23-204-029-0000 | 1230 S CHRISTIANA AVE | Owned by City - | RT-4 | 24 NORTH LAWNDALE | Unverified | |
| 16-22-109-029-0000 | 1414 S KENNETH AVE | Owned by City - | RT-4 | 24 NORTH LAWNDALE | Unverified | |
| 16-22-116-004-0000 | 1509 S KILBOURN AVE | Owned by City - | RT-4 | 24 NORTH LAWNDALE | Unverified | |
| 16-22-208-016-0000 | 1341 S KOSTNER AVE | Owned by City - | RT-4 | 24 NORTH LAWNDALE | Unverified | |
| 16-14-410-038-0000 | 3352 W POLK ST | Owned by City - | PD 535 | 24 EAST GARFIELD PARK | Verified | 8/20/2009 - |
| 16-14-403-018-0000 | 3240 W FLOURNOY ST | Owned by City - | RT-4 | 24 EAST GARFIELD PARK 24 AUSTIN | Unverified | |
| 16-15-312-011-0000 16-15-312-030-0000 | 4735 W ARTHINGTON ST 4722 W FIFTH AVE | Owned by City - Owned by City - | M1-2 M1-2 | 24 AUSTIN 24 AUSTIN | Unverified Unverified | |
| 16-14-421-010-0000 | 1012 S KEDZIE AVE | Owned by City - | M1-2 M1-2 | 24 NORTH LAWNDALE | Partially Verified | 9/22/1989 - |
| 16-14-308-032-0000 | 3620 W LEXINGTON ST | Owned by City - | RT-4 | 24 EAST GARFIELD PARK | Verified | 7/27/2017 - |
| 16-15-411-005-0000 | 4113 W FIFTH AVE | Owned by City - | RT-4 | 24 WEST GARFIELD PARK | Unverified | |
| 16-13-316-034-0000 | 3128 W TAYLOR ST | Owned by City - | C1-2 | 24 EAST GARFIELD PARK | Partially Verified | 12/15/1978 - |
| 16-22-208-036-0000 | 4342 W 14TH ST | Owned by City - | RT-4 | 24 NORTH LAWNDALE | Partially Verified | 3/19/1987 - |
| 16-14-422-027-0000 | 1120 S ST LOUIS AVE | Owned by City - | RT-4 | 24 NORTH LAWNDALE | Partially Verified | 10/28/1971 - |
| 16-22-110-007-0000 | 1419 S KENNETH AVE | Owned by City - | RT-4 | 24 NORTH LAWNDALE | Partially Verified | 5/20/1982 - |
| 16-23-215-016-0000 | 1441 S DRAKE AVE | Owned by City - | RT-4 | 24 NORTH LAWNDALE | Partially Verified | - |
| 16-22-201-028-0000 | 1216 S KILDARE AVE | Owned by City - | RT-4 | 24 NORTH LAWNDALE | Partially Verified | 8/20/1976 - |
| 16-15-415-016-0000 | 1129 S KOSTNER AVE | Owned by City - | PD 1352 | 24 NORTH LAWNDALE | Partially Verified | 12/30/1998 - |
| 16-22-117-005-0000 | 1513 S KENNETH AVE | Owned by City - | RT-4 | 24 NORTH LAWNDALE | Unverified | |
| 16-23-106-038-0000 | 1244 S CENTRAL PARK AVE | Owned by City - | RT-4 | 24 NORTH LAWNDALE | Unverified | - 40/4/40=0 |
| 16-14-422-019-0000 16-13-312-039-0000 | 3526 W GRENSHAW ST 3112 W ARTHINGTON ST | Owned by City - Owned by City - | RT-4 RT-4 | 24 NORTH LAWNDALE 24 EAST GARFIELD PARK | Partially Verified Partially Verified | 10/4/1976 - 11/9/1987 - |
| 16-13-312-039-0000 | 1650 S KARLOV AVE | Owned by City - | RS-3 | 24 NORTH LAWNDALE | Unverified | - 11/2/120/ - |
| | · · · · · · · · · · · · · · · · · · · | | | | | |

| 16-15-425-016-0000 | 925 S KILDARE AVE | Owned by City - | M1-2 | 24 WEST GARFIELD PARK | Partially Verified | 1/14/1999 - |
|------------------------------------------|----------------------------------------------------------------|-------------------------------------------------|-----------------|--------------------------------------------|--------------------------------------------|----------------------------|
| 16-23-224-030-0000 | 1524 S TRUMBULL AVE | Owned by City - | RT-4 | 24 NORTH LAWNDALE | Unverified - | |
| 16-13-316-016-0000 | 3131 W ARTHINGTON ST | Owned by City - | RT-4 | 24 EAST GARFIELD PARK | Partially Verified | 1/20/1977 - |
| 16-15-412-026-0000 | 4034 W LEXINGTON ST | Owned by City - | RS-3 | 24 WEST GARFIELD PARK | Unverified - | - |
| 16-23-223-001-0000 | 1501 S DRAKE AVE | Owned by City - Owned by City - | RT-4 M1-1 | 24 NORTH LAWNDALE 24 WEST GARFIELD PARK | Partially Verified - Unverified - | ≘ |
| 16-15-418-042-0000 16-23-215-013-0000 | 4004 W TAYLOR ST 1437 S DRAKE AVE | Owned by City - | RT-4 | 24 NORTH LAWNDALE | Partially Verified - | - |
| 16-23-110-035-0000 | 1356 S INDEPENDENCE BLVD | Owned by City - | RT-4 | 24 NORTH LAWNDALE | Partially Verified | 9/7/1989 - |
| 16-22-215-019-0000 | 1335 S KOMENSKY AVE | Owned by City - | RT-4 | 24 NORTH LAWNDALE | Partially Verified | 1/30/1975 - |
| 16-23-223-003-0000 | 1505 S DRAKE AVE | Owned by City - | RT-4 | 24 NORTH LAWNDALE | Partially Verified - | - |
| 16-15-316-043-0000 16-23-215-018-0000 | 4522 W FIFTH AVE 1445 S DRAKE AVE | Owned by City - Owned by City - | M1-1 RT-4 | 24 WEST GARFIELD PARK 24 NORTH LAWNDALE | Partially Verified Partially Verified - | 8/24/1979 - |
| 16-14-301-009-0000 | 3936 W FLOURNOY ST | Owned by City - | RT-4 | 24 WEST GARFIELD PARK | Partially Verified | 11/13/1974 - |
| 16-14-303-026-0000 | 3724 W FLOURNOY ST | Owned by City - | C1-1 | 24 EAST GARFIELD PARK | Unverified - | ,, |
| 16-14-401-041-0000 | 610 S HOMAN AVE | Owned by City - | M1-3 | 24 EAST GARFIELD PARK | Partially Verified | 1/15/1999 - |
| 16-23-110-033-0000 | 1344 S INDEPENDENCE BLVD | Owned by City - | RT-4 | 24 NORTH LAWNDALE | Partially Verified | 5/23/1978 - |
| 16-22-220-041-0000 | 1456 S KARLOV AVE | Owned by City - | RT-4 | 24 NORTH LAWNDALE | Partially Verified | 7/31/1979 - |
| 16-15-416-023-0000 16-23-117-021-0000 | 4226 W TAYLOR ST 1402 S INDEPENDENCE BLVD | Owned by City - Owned by City - | M1-2 RT-4 | 24 WEST GARFIELD PARK 24 NORTH LAWNDALE | Unverified - Partially Verified | 12/3/1974 - |
| 16-14-313-026-0000 | 3952 W ARTHINGTON ST | Owned by City - | C1-2 | 24 WEST GARFIELD PARK | Partially Verified | 6/12/1984 - |
| 16-22-110-024-0000 | 1406 S KOSTNER AVE | Owned by City - | RT-4 | 24 NORTH LAWNDALE | Partially Verified | 1/4/1972 - |
| 16-15-425-017-0000 | 915 S KILDARE AVE | Owned by City - | M1-2 | 24 WEST GARFIELD PARK | Partially Verified | 1/14/1999 - |
| 16-14-313-027-0000 | 3950 W ARTHINGTON ST | Owned by City - | RT-4 | 24 WEST GARFIELD PARK | Partially Verified | 1/30/1975 - |
| 16-13-316-021-0000 | 3119 W ARTHINGTON ST | Owned by City - | RT-4 | 24 EAST GARFIELD PARK | Partially Verified | 9/17/1986 - |
| 16-13-325-034-0000 16-22-115-038-0000 | 1140 S ALBANY AVE 4512 W 16TH ST | Owned by City - Owned by City - | RT-4 M1-2 | 24 NORTH LAWNDALE 24 NORTH LAWNDALE | Partially Verified Unverified - | 11/17/1969 - |
| 16-22-226-027-0000 | 1512 S KEELER AVE | Owned by City - | RT-4 | 24 NORTH LAWNDALE | Partially Verified | 6/20/1978 - |
| 16-15-418-043-0000 | 4002 W TAYLOR ST | Owned by City - | M1-1 | 24 WEST GARFIELD PARK | Unverified - | - |
| 16-15-409-001-0000 | 4229 W FIFTH AVE | Owned by City - | RT-4 | 24 WEST GARFIELD PARK | Unverified - | - |
| 16-23-108-030-0000 | 1342 S SPRINGFIELD AVE | Owned by City - | RT-4 | 24 NORTH LAWNDALE | Partially Verified | 8/19/1977 - |
| 16-15-415-022-0000 16-23-215-029-0000 | 1101 S KOSTNER AVE 1444 S ST LOUIS AVE | Owned by City - Owned by City - | PD 1352 RT-4 | 24 NORTH LAWNDALE 24 NORTH LAWNDALE | Partially Verified Partially Verified - | 4/13/1995 - |
| 16-23-114-024-0000 | 1414 S HARDING AVE | Owned by City - | RT-4 | 24 NORTH LAWNDALE | Unverified - | - |
| 16-13-325-035-0000 | 1144 S ALBANY AVE | Owned by City - | B3-3 | 24 NORTH LAWNDALE | Partially Verified | 6/17/1969 - |
| 16-22-203-039-0000 | 1250 S KEELER AVE | Owned by City - | RT-4 | 24 NORTH LAWNDALE | Partially Verified | 9/5/1979 - |
| 16-22-406-039-0000 | 4043 W 16TH ST | Owned by City - | B3-2 | 24 NORTH LAWNDALE | Partially Verified | 8/19/1977 - |
| 16-15-427-038-0000 | 4110 W ROOSEVELT RD | Owned by City - | C1-2 | 24 NORTH LAWNDALE | Partially Verified | 8/21/1974 - |
| 16-23-400-065-0000 16-22-406-001-0000 | 1658 S DRAKE AVE | Owned by City - | RT-4 B3-2 | 24 NORTH LAWNDALE 24 NORTH LAWNDALE | Unverified - Unverified - | - |
| 16-22-406-001-0000 | 4055 W 16TH ST 4126 W FIFTH AVE | Owned by City - Owned by City - | RT-4 | 24 WEST GARFIELD PARK | Partially Verified - | - |
| 16-15-407-022-0000 | 619 S KARLOV AVE | Owned by City - | RT-4 | 24 WEST GARFIELD PARK | Partially Verified | 9/2/1986 - |
| 16-23-217-007-0000 | 1427 S TRUMBULL AVE | Owned by City - | RT-4 | 24 NORTH LAWNDALE | Partially Verified - | - |
| 16-22-207-021-0000 | 1259 S KOMENSKY AVE | Owned by City - | RT-4 | 24 NORTH LAWNDALE | Partially Verified | 2/11/1972 - |
| 16-15-417-036-0000 | 4116 W TAYLOR ST | Owned by City - | M1-1 | 24 WEST GARFIELD PARK | Partially Verified | 1/2/1973 - |
| 16-22-230-038-0000 | 4012 W 16TH ST | Owned by City - | B3-2 B3-1 | 24 NORTH LAWNDALE | Partially Verified | 4/25/1972 - |
| 16-22-223-035-0000 16-23-214-027-0000 | 1558 S KOLIN AVE 1442 S DRAKE AVE | Owned by City - Owned by City - | B3-1 RT-4 | 24 NORTH LAWNDALE 24 NORTH LAWNDALE | Partially Verified Partially Verified - | 11/14/1989 - |
| 16-23-105-001-0000 | 3659 W ROOSEVELT RD | Owned by City - | B3-2 | 24 NORTH LAWNDALE | Partially Verified | 9/28/1989 - |
| 16-14-303-025-0000 | 615 S INDEPENDENCE BLVD | Owned by City - | B3-3 | 24 EAST GARFIELD PARK | Unverified - | |
| 16-13-308-040-0000 | 3116 W POLK ST | Owned by City - | RT-4 | 24 EAST GARFIELD PARK | Partially Verified | 11/18/1969 - |
| 16-15-125-024-0000 | 4746 W HARRISON ST | Owned by City - | M1-2 | 24 AUSTIN | Partially Verified | 4/23/1987 - |
| 16-23-104-033-0000 16-14-300-002-0000 | 1252 S LAWNDALE AVE 3955 W FIFTH AVE | Owned by City - Owned by City - | RT-4 C1-2 | 24 NORTH LAWNDALE 24 WEST GARFIELD PARK | Partially Verified Partially Verified | 7/10/1975 - 4/23/2002 - |
| 16-15-425-003-0000 | 1151 S KOSTNER AVE | Owned by City - | PD 1352 | 24 NORTH LAWNDALE | Partially Verified | 5/8/1998 - |
| 16-22-204-030-0000 | 1232 S KEDVALE AVE | Owned by City - | RT-4 | 24 NORTH LAWNDALE | Unverified - | - |
| 16-23-127-016-0000 | 1545 S RIDGEWAY AVE | Owned by City - | RT-4 | 24 NORTH LAWNDALE | Unverified - | - |
| 16-23-202-004-0000 | 1253 S CENTRAL PARK AVE | Owned by City - | RT-4 | 24 NORTH LAWNDALE | Partially Verified - | - |
| 16-23-124-001-0000 16-14-500-074-0000 | 1501 S SPRINGFIELD AVE 3608 W FLOURNOY ST | Owned by City - Owned by City - | RT-4 RT-4 | 24 NORTH LAWNDALE 24 EAST GARFIELD PARK | Partially Verified Unverified - | 7/21/1980 - |
| 16-23-306-012-0000 | 1641 S LAWNDALE AVE | Owned by City - | RT-4 | 24 NORTH LAWNDALE | Partially Verified - | - |
| 16-14-422-009-0000 | 3531 W FILLMORE ST | Owned by City - | M1-2 | 24 NORTH LAWNDALE | Partially Verified | 7/9/2018 - |
| 16-23-105-014-0000 | 1235 S LAWNDALE AVE | Owned by City - | RT-4 | 24 NORTH LAWNDALE | Partially Verified | 2/7/1980 - |
| 16-14-426-029-0000 | 3522 W ROOSEVELT RD | Owned by City - | PD 793 | 24 NORTH LAWNDALE | Partially Verified | 4/21/1969 - |
| 16-22-229-042-0000 | 4557 W 16TH ST | Owned by City - | M2-3 | 24 NORTH LAWNDALE | Partially Verified | 4/10/1972 - |
| 16-23-128-036-0000 16-13-316-024-0000 | 3640 W 16TH ST 3113 W ARTHINGTON ST | Owned by City - | B3-2 RT-4 | 24 NORTH LAWNDALE 24 EAST GARFIELD PARK | Unverified - Partially Verified | 5/22/1978 - |
| 16-15-415-014-0000 | 1125 S KOSTNER AVE | Owned by City - Owned by City - | PD 1352 | 24 NORTH LAWNDALE | Partially Verified | 6/21/1999 - |
| 16-23-300-023-0000 | 1614 S HARDING AVE | Owned by City - | RT-4 | 24 NORTH LAWNDALE | Unverified - | - |
| 16-22-223-030-0000 | 1540 S KOLIN AVE | Owned by City - | RT-4 | 24 NORTH LAWNDALE | Partially Verified | 1/6/1989 - |
| 16-22-223-019-0000 | 1500 S KOLIN AVE | Owned by City - | RT-4 | 24 NORTH LAWNDALE | Unverified - | - |
| 16-15-425-015-0000 | 4340 W ROOSEVELT RD | Owned by City - | PD 1352 | 24 NORTH LAWNDALE | Partially Verified | 5/21/1998 - |
| 16-22-211-040-0000 16-23-402-023-0000 | 1344 S KEELER AVE 1606 S TRUMBULL AVE | Owned by City - Owned by City - | RT-4 RT-4 | 24 NORTH LAWNDALE 24 NORTH LAWNDALE | Partially Verified Partially Verified - | 3/1/1973 - |
| 16-23-121-020-0000 | 1423 S MILLARD AVE | Owned by City - | RT-4 | 24 NORTH LAWNDALE | Partially Verified | 4/8/1972 - |
| 16-15-312-025-0000 | 4704 W FIFTH AVE | Owned by City - | M1-2 | 24 AUSTIN | Unverified - | - |
| 16-15-412-018-0000 | 4009 W FIFTH AVE | Owned by City - | B3-2 | 24 WEST GARFIELD PARK | Unverified - | - |
| 16-22-208-039-0000 | 4334 W 14TH ST | Owned by City - | RT-4 | 24 NORTH LAWNDALE | Partially Verified | 9/19/1972 - |
| 16-14-324-045-0000 | 1122 S INDEPENDENCE BLVD | Owned by City - | RT-4 | 24 NORTH LAWNDALE | Unverified - | - |
| 16-15-425-002-0000 16-23-117-007-0000 | 1147 S KOSTNER AVE 1421 S AVERS AVE | Owned by City - Owned by City - | PD 1352 RT-4 | 24 NORTH LAWNDALE 24 NORTH LAWNDALE | Partially Verified Partially Verified | 5/8/1998 - 9/20/1976 - |
| 16-23-215-028-0000 | 1442 S ST LOUIS AVE | Owned by City - | RT-4 | 24 NORTH LAWNDALE | Partially Verified - | 5/20/15/0 |
| 16-22-227-018-0000 | 1504 S KEDVALE AVE | Owned by City - | RT-4 | 24 NORTH LAWNDALE | Partially Verified | 12/10/1979 - |
| 16-23-201-018-0000 | 1231 S ST LOUIS AVE | Owned by City - | RT-4 | 24 NORTH LAWNDALE | Partially Verified - | = |
| 16-14-422-018-0000 | 3530 W GRENSHAW ST | Owned by City - | RT-4 | 24 NORTH LAWNDALE | Partially Verified | 5/1/1984 - |
| 16-23-126-013-0000 | 1547 S HAMLIN AVE | Owned by City - | RT-4 | 24 NORTH LAWNDALE | Partially Verified | 12/16/1974 - |
| 16-23-115-014-0000 16-23-402-024-0000 | 1427 S HARDING AVE 1608 S TRUMBULL AVE | Owned by City - Owned by City - | RT-4 RT-4 | 24 NORTH LAWNDALE 24 NORTH LAWNDALE | Partially Verified Unverified - | 4/14/1972 - |
| 16-15-416-024-0000 | 4224 W TAYLOR ST | Owned by City - | M1-2 | 24 WEST GARFIELD PARK | Unverified - | - |
| 16-22-207-020-0000 | 1255 S KOMENSKY AVE | Owned by City - | RT-4 | 24 NORTH LAWNDALE | Partially Verified | 5/21/1970 - |
| 16-23-129-004-0000 | 1511 S MILLARD AVE | Owned by City - | RT-4 | 24 NORTH LAWNDALE | Partially Verified - | - |
| 16-23-114-034-0000 | 1438 S HARDING AVE | Owned by City - | RT-4 | 24 NORTH LAWNDALE | Unverified - | - |
| 16-23-300-025-0000 16-15-410-010-0000 | 1616 S HARDING AVE 743 S KEELER AVE | Owned by City - Owned by City - | RT-4 RS-3 | 24 NORTH LAWNDALE 24 WEST GARFIELD PARK | Partially Verified - Partially Verified | - 2/21/1985 - |
| 16-15-312-027-0000 | 4736 W FIFTH AVE | Owned by City - | M1-2 | 24 AUSTIN | Unverified - | |
| 16-15-413-027-0000 | 736 S PULASKI RD | Owned by City - | B3-2 | 24 WEST GARFIELD PARK | Unverified - | - |
| 16-13-316-020-0000 | | Owned by City - | RT-4 | 24 EAST GARFIELD PARK | Partially Verified | 2/28/1978 - |
| | 3123 W ARTHINGTON ST | | | | | |
| 16-23-117-035-0000 | 1446 S HAMLIN AVE | Owned by City - | RT-4 | 24 NORTH LAWNDALE | Partially Verified | 7/23/1985 - |
| 16-23-121-018-0000 | 1446 S HAMLIN AVE 1447 S MILLARD AVE | Owned by City - Owned by City - | RT-4 | 24 NORTH LAWNDALE | Partially Verified | 7/23/1985 - 7/24/1981 - |
| 16-23-121-018-0000 16-23-217-009-0000 | 1446 S HAMLIN AVE 1447 S MILLARD AVE 1433 S TRUMBULL AVE | Owned by City - Owned by City - Owned by City - | RT-4 RT-4 | 24 NORTH LAWNDALE 24 NORTH LAWNDALE | Partially Verified Partially Verified - | 7/24/1981 - |
| 16-23-121-018-0000 | 1446 S HAMLIN AVE 1447 S MILLARD AVE | Owned by City - Owned by City - | RT-4 | 24 NORTH LAWNDALE | Partially Verified | |

| 16-22-203-029-0000 16-23-208-003-0000 16-13-312-041-0000 | | | | | | |
|-----------------------------------------------------------------------------------------------------------------------------------------------------------------------------------------------------------------------------------------------------------------------------------------------------------------------------------------------------------------------------------------------------------------------------------------------------------------------------------------------------------------------------------------------------------------------------------------------------------------------------------------------------------------------------------------------------------------------------------------------------------------------------------------------------------------------------------------------------------------------------------------------------------------------------------------------------------------------------------------------------------------------------------------------------------------------------------------------------------------------------------------------------------------------------------------------------------------------------------------------------------------|----------------------------------------------------------------------------------------------------------------------------------------------------------------------------------------------------------------------------------------------------------------------------------------------------------------------------------------------------------------------------------------------------------------------------------------------------------------------------------------------------------------------------------------------------------------------------------------------------------------------------------------------------------------------------------------------------------------------------------------------------------------------------------------------------------------------------------------------------------------------------------|-----------------------------------------------------------------------------------------------------------------------------------------------------------------------------------------------------------------------------------------------------------------------------------------------------------------------------------------------------------------------------------------------------------------------------------------------------------------------------------------------------------------------------------------------------------------------------------------------------------------------------------------------------------------------------------------------------------------------------------------------------------------------------------------------------------------------------------------------------------------------------------------------------------------------------------------------------------------------------------------------------------------------------------|----------------------------------------------------------------------------------------------------------------------|--------------------------------------------------------------------------------------------------------------------------------------------------------------------------------------------------------------------------------------------------------------------------------------------------------------------------------------------------------------------------------------------------------------------------------------------------------------------------------------------------------------------------------------------------------------------------------------------------------------------------------------------------------------------------------------------------------------------------------------------------------------------------------------------------------------------------------------------------------------------------------------------------------------------------------------------------------------------------------------------------------------------------------------------------------------------------------------------------------------------------------------------------------------------------------------------------------------------------------------------------------------------------------------------------------------------------------------------------------------------------------------------------------------------------------------------------------------------------------------------------------------------------------------------------------------------------------------------------------------------------------------------------------------------------------------------------------------------------------------------------------------------------------------------------------------------------------------------------------------------------------------------------------------------------------------------------------------------------------------------------------------------------------------------------------------------------------------------------------------------------------|-----------------------------------------------------------------------------------------------------------------------------------------------------------------------------------------------------------------------------------------------------------------------------------------------------------------------------------------------------------------------------------------------------------------------------------------------------------------------------------------------------------------------------------------------------------------------------------------------------------------------------------------------------------------------------------------------------------------------------------------------------------------------------------------------------------------------------------------------------------------------------------------------------------------------------------------------------------------------------------------------------------------------------------------------------------------------------------------------------------------------------------------------------------------------------------------------------------------------------------------------------------------------------------------------------------------------------------------------------------------------------------------------------|----------------------------------------------------------------------------------------------------------------------------------------------------------------|
| | 1220 S KEELER AVE | Owned by City - | RT-4 RT-4 | 24 NORTH LAWNDALE | Partially Verified | 5/11/1982 - |
| 10 13 312 041 0000 | 1323 S CENTRAL PARK AVE 3108 W ARTHINGTON ST | Owned by City - Owned by City - | RT-4 | 24 NORTH LAWNDALE 24 EAST GARFIELD PARK | Unverified - Partially Verified | 10/1/1973 - |
| 16-15-312-031-0000 | 4718 W FIFTH AVE | Owned by City - | M1-2 | 24 AUSTIN | Unverified - | 10/1/19/3 |
| 16-22-110-025-0000 | 1408 S KOSTNER AVE | Owned by City - | RT-4 | 24 NORTH LAWNDALE | Partially Verified | 2/9/1976 - |
| 16-15-121-003-0000 | 411 S CICERO AVE | Owned by City - | B3-2 | 24 AUSTIN | Partially Verified | 6/12/1980 - |
| 16-23-123-018-0000 | 1500 S SPRINGFIELD AVE | Owned by City - | RT-4 | 24 NORTH LAWNDALE | Partially Verified | 1/14/1986 - |
| 16-22-405-012-0000 | 1617 S KEDVALE AVE | Owned by City - | RS-3 | 24 NORTH LAWNDALE | Unverified - | = |
| 16-23-225-021-0000 | 1500 S HOMAN AVE | Owned by City - | RT-4 | 24 NORTH LAWNDALE | Partially Verified - | - |
| 16-23-403-010-0000 | 1631 S TRUMBULL AVE | Owned by City - | RT-4 | 24 NORTH LAWNDALE | Unverified - | - |
| 16-23-208-022-0000 | 3534 W DOUGLAS BLVD | Owned by City - | RT-4 | 24 NORTH LAWNDALE | Partially Verified - | - |
| 16-23-214-016-0000 | 3559 W DOUGLAS BLVD | Owned by City - | RT-4 | 24 NORTH LAWNDALE | Unverified - | - |
| 16-23-303-045-0000 | 1658 S HAMLIN AVE | Owned by City - | RT-4 | 24 NORTH LAWNDALE | Partially Verified - | |
| 16-22-109-007-0000 | 1417 S KILBOURN AVE | Owned by City - | RT-4 | 24 NORTH LAWNDALE | Partially Verified | 3/1/1973 - |
| 16-23-224-040-0000 | 1554 S TRUMBULL AVE | Owned by City - | B3-2 | 24 NORTH LAWNDALE | Partially Verified - | - |
| 16-22-411-015-0000 | 4132 W 19TH ST | Owned by City - | PD 10 | 24 NORTH LAWNDALE | Unverified - | 40/22/4074 |
| 16-22-219-033-0000 | 1442 S KEDVALE AVE | Owned by City - | RT-4 | 24 NORTH LAWNDALE | Partially Verified | 10/22/1974 - 5/22/1978 - |
| 16-22-214-041-0000 | 1346 S KOMENSKY AVE | Owned by City - | RT-4 RT-4 | 24 NORTH LAWNDALE 24 NORTH LAWNDALE | Partially Verified | 5/22/1978 - |
| 16-23-129-021-0000 16-23-208-021-0000 | 1500 S CENTRAL PARK AVE 3536 W DOUGLAS BLVD | Owned by City - Owned by City - | RT-4 | 24 NORTH LAWNDALE 24 NORTH LAWNDALE | Partially Verified - Partially Verified - | - |
| 16-14-408-023-0000 | 3554 W POLK ST | Owned by City - | RT-4 | 24 EAST GARFIELD PARK | Partially Verified | 4/27/1976 - |
| 16-23-124-018-0000 | 1524 S AVERS AVE | Owned by City - | RT-4 | 24 NORTH LAWNDALE | Partially Verified | 2/26/1973 - |
| 16-23-403-028-0000 | 1618 S HOMAN AVE | Owned by City - | RT-4 | 24 NORTH LAWNDALE | Partially Verified - | -,, |
| 16-23-114-033-0000 | 1436 S HARDING AVE | Owned by City - | RT-4 | 24 NORTH LAWNDALE | Unverified - | - |
| 16-22-215-009-0000 | 1327 S KOMENSKY AVE | Owned by City - | RT-4 | 24 NORTH LAWNDALE | Partially Verified | 5/31/1972 - |
| 16-22-228-036-0000 | 4126 W 16TH ST | Owned by City - | B3-2 | 24 NORTH LAWNDALE | Partially Verified | 6/27/1989 - |
| 16-23-128-001-0000 | 1505 S LAWNDALE AVE | Owned by City - | RT-4 | 24 NORTH LAWNDALE | Partially Verified - | - |
| 16-23-106-035-0000 | 1236 S CENTRAL PARK AVE | Owned by City - | RT-4 | 24 NORTH LAWNDALE | Partially Verified | 8/6/1974 - |
| 16-23-115-039-0000 | 1448 S SPRINGFIELD AVE | Owned by City - | RT-4 | 24 NORTH LAWNDALE | Partially Verified | 6/30/1972 - |
| 16-22-404-039-0000 | 1636 S KEDVALE AVE | Owned by City - | RS-3 | 24 NORTH LAWNDALE | Unverified - | - |
| 16-22-205-007-0000 | 4103 W ROOSEVELT RD | Owned by City - | C1-2 | 24 NORTH LAWNDALE | Unverified - | - |
| 16-23-209-030-0000 | 3412 W DOUGLAS BLVD | Owned by City - | RT-4 | 24 NORTH LAWNDALE | Partially Verified - | |
| 16-15-417-048-0000 | 4101 W ARTHINGTON ST | Owned by City - | RS-3 | 24 WEST GARFIELD PARK | Partially Verified | 3/10/1982 - |
| 16-15-312-034-0000 | 4708 W FIFTH AVE | Owned by City - | M1-2 | 24 AUSTIN | Unverified - | |
| 16-22-201-044-0000 | 1256 S KILDARE AVE | Owned by City - | RT-4 | 24 NORTH LAWNDALE | Partially Verified | 3/9/1982 - |
| 16-14-319-006-0000 | 3938 W FILLMORE ST | Owned by City - | RT-4 RT-4 | 24 NORTH LAWNDALE 24 NORTH LAWNDALE | Partially Verified | 5/29/1981 - |
| 16-23-202-013-0000 16-23-128-017-0000 | 3521 W 12TH PL | Owned by City - | RT-4 | 24 NORTH LAWNDALE 24 NORTH LAWNDALE | Partially Verified - Partially Verified - | - |
| 16-23-128-017-0000 | 1504 S MILLARD AVE 1523 S KILBOURN AVE | Owned by City - Owned by City - | RT-4 | 24 NORTH LAWNDALE | Partially Verified - | 10/18/1979 - |
| 16-22-413-025-0000 | 1804 S PULASKI RD | Owned by City - | C1-2 | 24 NORTH LAWNDALE | Unverified - | 10/10/19/9 - |
| 16-22-200-022-0000 | 1247 S KOSTNER AVE | Owned by City - | RT-4 | 24 NORTH LAWNDALE | Partially Verified | 4/3/1984 - |
| 16-14-309-025-0000 | 3942 W POLK ST | Owned by City - | RT-4 | 24 WEST GARFIELD PARK | Unverified - | 4/3/1304 |
| 16-23-217-010-0000 | 1435 S TRUMBULL AVE | Owned by City - | RT-4 | 24 NORTH LAWNDALE | Partially Verified - | _ |
| 16-23-126-030-0000 | 1544 S RIDGEWAY AVE | Owned by City - | RT-4 | 24 NORTH LAWNDALE | Partially Verified | 4/2/1970 - |
| 16-23-305-002-0000 | 1605 S RIDGEWAY AVE | Owned by City - | B3-2 | 24 NORTH LAWNDALE | Unverified - | - |
| 16-23-222-016-0000 | 1547 S CENTRAL PARK AVE | Owned by City - | RT-4 | 24 NORTH LAWNDALE | Unverified - | - |
| 16-22-406-006-0000 | 4045 W 16TH ST | Owned by City - | B3-2 | 24 NORTH LAWNDALE | Partially Verified | 1/20/1977 - |
| 16-23-103-001-0000 | 3825 W ROOSEVELT RD | Owned by City - | B3-2 | 24 NORTH LAWNDALE | Partially Verified | 10/20/1972 - |
| 16-22-208-037-0000 | 4338 W 14TH ST | Owned by City - | RT-4 | 24 NORTH LAWNDALE | Partially Verified | 9/7/1989 - |
| 16-23-104-024-0000 | 1228 S LAWNDALE AVE | Owned by City - | RT-4 | 24 NORTH LAWNDALE | Unverified - | = |
| 16-14-303-020-0000 | 613 S INDEPENDENCE BLVD | Owned by City - | B3-3 | 24 EAST GARFIELD PARK | Unverified - | - |
| 16-13-316-023-0000 | 3115 W ARTHINGTON ST | Owned by City - | RT-4 | 24 EAST GARFIELD PARK | Partially Verified | 4/9/1975 - |
| 16-13-325-039-0000 | 3116 W ROOSEVELT RD | Owned by City - | B3-3 | 24 NORTH LAWNDALE | Partially Verified | 2/4/1980 - |
| 16-22-116-035-0000 | 1542 S KENNETH AVE | Owned by City - | RT-4 | 24 NORTH LAWNDALE | Unverified - | |
| 16-23-110-036-0000 | 1336 S INDEPENDENCE BLVD | Owned by City - | RT-4 | 24 NORTH LAWNDALE | Partially Verified | 9/1/1971 - |
| 16-13-312-033-0000 | 3128 W ARTHINGTON ST | Owned by City - | RT-4 | 24 EAST GARFIELD PARK | Partially Verified | 3/1/1973 - |
| 16-23-209-019-0000 | 1324 S HOMAN AVE | Owned by City - | RT-4 RT-4 | 24 NORTH LAWNDALE 24 NORTH LAWNDALE | Partially Verified - | 12/28/1979 - |
| 16-23-112-004-0000 16-15-404-031-0000 | 1309 S LAWNDALE AVE 704 S KEELER AVE | Owned by City - Owned by City - | RT-4 | 24 WEST GARFIELD PARK | Partially Verified Partially Verified | 3/1/1973 - |
| | | | RT-4 | 24 NORTH LAWNDALE | Unverified - | 3/1/15/3 - |
| | 1400 S KOMENSKY AVE | | 1111-4 | 24 NORTH LAWNDALL | | _ |
| 16-22-221-024-0000 16-23-216-014-0000 | 1400 S KOMENSKY AVE | Owned by City - | RT-4 | 24 NORTH LAWNDALE | Partially Verified - | - |
| 16-23-216-014-0000 | 1445 S ST LOUIS AVE | Owned by City - | RT-4 RT-4 | 24 NORTH LAWNDALE 24 WEST GARFIELD PARK | Partially Verified - Univerified - | - - |
| 16-23-216-014-0000 16-15-412-029-0000 | 1445 S ST LOUIS AVE 4031 W FIFTH AVE | Owned by City - Owned by City - | RT-4 RT-4 RM-5 | 24 WEST GARFIELD PARK | Unverified - | - - - |
| 16-23-216-014-0000 | 1445 S ST LOUIS AVE | Owned by City - Owned by City - Owned by City - | RT-4 | | Unverified - Unverified - | - - - - 9/13/1977 - |
| 16-23-216-014-0000 16-15-412-029-0000 16-14-318-028-0000 | 1445 S ST LOUIS AVE 4031 W FIFTH AVE 914 S INDEPENDENCE BLVD | Owned by City - Owned by City - | RT-4 RM-5 | 24 WEST GARFIELD PARK 24 WEST GARFIELD PARK | Unverified - | - - - - 9/13/1977 - |
| 16-23-216-014-0000 16-15-412-029-0000 16-14-318-028-0000 16-22-226-033-0000 | 1445 S ST LOUIS AVE 4031 W FIFTH AVE 914 S INDEPENDENCE BLVD 1532 S KEELER AVE | Owned by City - Owned by City - Owned by City - Owned by City - | RT-4 RM-5 RT-4 | 24 WEST GARFIELD PARK 24 WEST GARFIELD PARK 24 NORTH LAWNDALE | Unverified - Unverified - Partially Verified | - - - 9/13/1977 - - |
| 16-23-216-014-0000 16-15-412-029-0000 16-14-318-028-0000 16-22-226-033-0000 16-14-328-040-0000 | 1445 S ST LOUIS AVE 4031 W FIFTH AVE 914 S INDEPENDENCE BLVD 1532 S KEELER AVE 3714 W ROOSEVELT RD | Owned by City - | RT-4 RM-5 RT-4 C1-2 | 24 WEST GARFIELD PARK 24 WEST GARFIELD PARK 24 NORTH LAWNDALE 24 NORTH LAWNDALE | Unverified - Unverified - Partially Verified Unverified - | 9/13/1977 - - - 10/4/1984 - |
| 16-23-216-014-0000 16-15-412-029-0000 16-14-318-028-0000 16-22-226-033-0000 16-14-328-040-0000 16-23-217-011-0000 | 1445 S ST LOUIS AVE 4031 W FIFTH AVE 914 S INDEPENDENCE BLVD 1532 S KEELER AVE 3714 W ROOSEVELT RD 1437 S TRUMBULL AVE | Owned by City - | RT-4 RM-5 RT-4 C1-2 RT-4 | 24 WEST GARFIELD PARK 24 WEST GARFIELD PARK 24 NORTH LAWNDALE 24 NORTH LAWNDALE 24 NORTH LAWNDALE | Unverified - Unverified - Partially Verified Unverified - Partially Verified - | - |
| 16-23-216-014-0000 16-15-412-029-0000 16-13-418-028-0000 16-22-226-033-0000 16-14-328-040-0000 16-23-217-011-0000 16-23-102-001-0000 | 1445 S ST LOUIS AVE 4031 W FIFTH AVE 914 5 INDEPENDENCE BLVD 1532 S KEELER AVE 3714 W ROOSEVELT RD 1437 S TRUMBULL AVE 3859 W ROOSEVELT RD | Owned by City - | RT-4 RM-5 RT-4 C1-2 RT-4 B3-2 | 24 WEST GARFIELD PARK 24 WEST GARFIELD PARK 24 NORTH LAWNDALE 24 NORTH LAWNDALE 24 NORTH LAWNDALE 24 NORTH LAWNDALE | Unverified - Unverified - Partially Verified Unverified - Partially Verified - Partially Verified | - - 10/4/1984 - 8/22/1977 - |
| 16-23-216-014-0000 16-15-412-029-0000 16-13-418-028-0000 16-22-226-033-0000 16-14-328-040-0000 16-23-217-011-0000 16-23-102-001-0000 16-22-213-017-0000 16-22-213-017-0000 16-22-200-023-0000 | 1445 S ST LOUIS AVE 4031 W FIFTH AVE 914 S INDEPENDENCE BLVD 1532 S KEELER AVE 3714 W ROOSEVELT RD 1437 S TRUMBULL AVE 3859 W ROOSEVELT RD 1340 S KARLOV AVE 4025 W 16TH ST 1249 S KOSTNER AVE | Owned by City - | RT-4 RM-5 RT-4 C1-2 RT-4 B3-2 RT-4 B3-2 RT-4 | 24 WEST GARFIELD PARK 24 WEST GARFIELD PARK 24 NORTH LAWNDALE | Unverified - Unverified - Partially Verified Unverified - Partially Verified - Partially Verified Partially Verified Unverified - Partially Verified Partially Verified | - 10/4/1984 - 8/22/1977 - - 4/3/1984 - |
| 16-23-216-014-0000 16-15-412-029-0000 16-13-4318-028-0000 16-22-226-033-0000 16-14-328-040-0000 16-23-217-011-0000 16-23-102-001-0000 16-22-2407-001-0000 16-22-2000-023-0000 16-14-403-020-0000 | 1445 S ST LOUIS AVE 4031 W FIFTH AVE 914 S INDEPENDENCE BLVD 1532 S KEELER AVE 3714 W ROOSEVELT RD 1437 S TRUMBULL AVE 3859 W ROOSEVELT RD 1340 S KARLOV AVE 4025 W 16TH ST 1249 S KOSTNER AVE 3232 W FLOURNOY ST | Owned by City | RT-4 RM-5 RT-4 C1-2 RT-4 B3-2 RT-4 B3-2 RT-4 RT-4 | 24 WEST GARFIELD PARK 24 WEST GARFIELD PARK 24 NORTH LAWNDALE 24 FAST GARFIELD PARK | Unverified - Unverified - Partially Verified - Partially Verified - Partially Verified - Partially Verified Unverified - Partially Verified Unverified - Partially Verified Partially Verified | - - 10/4/1984 - 8/22/1977 - |
| 16-23-216-014-0000 16-15-412-029-0000 16-14-318-028-0000 16-22-226-033-0000 16-24-328-040-0000 16-23-217-011-0000 16-22-213-017-0000 16-22-213-017-0000 16-22-200-023-0000 16-14-403-020-0000 16-14-326-034-0000 | 1445 S ST LOUIS AVE 4031 W FIFTH AVE 914 SINDEPENDENCE BLVD 1532 S KEELER AVE 3714 W ROOSEVELT RD 1437 S TRUMBULL AVE 3859 W ROOSEVELT RD 1340 S KARLOV AVE 4025 W 16TH ST 1249 S KOSTNER AVE 3232 W FLOURNOY ST 3924 W ROOSEVELT RD | Owned by City - | RT-4 RM-5 RT-4 C1-2 RT-4 B3-2 RT-4 B3-2 RT-4 RT-4 C1-2 | 24 WEST GARFIELD PARK 24 WEST GARFIELD PARK 24 NORTH LAWNDALE 24 EAST GARFIELD PARK 26 NORTH LAWNDALE | Unverified - Unverified - Partially Verified - Unverified - Unverified - | - 10/4/1984 - 8/22/1977 - - 4/3/1984 - |
| 16-23-216-014-0000 16-15-412-029-0000 16-14-318-028-0000 16-22-226-033-0000 16-14-328-040-0000 16-23-107-011-0000 16-23-107-001-0000 16-22-213-017-0000 16-22-200-023-0000 16-14-403-020-00000 16-14-326-034-00000 16-14-326-037-00000 | 1445 S ST LOUIS AVE 4031 W FIFTH AVE 914 S INDEPENDENCE BLVD 1532 S KEELER AVE 3714 W ROOSEVELT RD 1437 S TRUMBULL AVE 3859 W ROOSEVELT RD 1340 S KARLOV AVE 4025 W 16TH ST 1249 S KOSTNER AVE 3232 W FLOURNOY ST 3924 W ROOSEVELT RD 3842 W LEXINGTON ST | Owned by City - | RT-4 RM-5 RT-4 C1-2 RT-4 B3-2 RT-4 B3-2 RT-4 C1-2 RT-4 | 24 WEST GARFIELD PARK 24 WEST GARFIELD PARK 24 NORTH LAWNDALE 24 EAST GARFIELD PARK 24 NORTH LAWNDALE 24 WEST GARFIELD PARK 26 WEST GARFIELD PARK | Unverified - Unverified - Partially Verified Unverified - Partially Verified - Partially Verified Partially Verified Unverified - Partially Verified Unverified - Unverified - Unverified - Unverified - Unverified - | - 10/4/1984 - 8/22/1977 - - 4/3/1984 - |
| 16-23-216-014-0000 16-15-412-029-0000 16-14-318-028-0000 16-22-226-033-0000 16-14-328-040-0000 16-23-217-011-0000 16-22-213-017-0000 16-22-407-001-0000 16-22-000-023-0000 16-14-403-020-0000 16-14-326-034-0000 16-14-326-037-0000 16-23-214-032-0000 | 1445 S ST LOUIS AVE 4031 W FIFTH AVE 914 5 INDEPENDENCE BLVD 1532 S KEELER AVE 3714 W ROOSEVELT RD 1437 S TRUMBULL AVE 3859 W ROOSEVELT RD 1340 S KARLOV AVE 4025 W 16TH ST 1249 S KOSTNER AVE 3232 W FLOURNOY ST 3924 W ROOSEVELT RD 3842 W LEXINGTON ST 3555 W DOUGLAS BLVD | Owned by City | RT-4 RM-5 RT-4 C1-2 RT-4 B3-2 RT-4 B3-2 RT-4 RT-4 C1-2 RT-4 | 24 WEST GARFIELD PARK 24 WEST GARFIELD PARK 24 NORTH LAWNDALE 24 EAST GARFIELD PARK 24 NORTH LAWNDALE 24 WEST GARFIELD PARK 24 NORTH LAWNDALE | Unverified - Unverified - Partially Verified - Partially Verified - Partially Verified - Partially Verified Unverified - Partially Verified Unverified - Partially Verified Unverified - Unverified - Unverified - Unverified - Unverified - | 10/4/1984 - 8/22/1977 - 4/3/1984 - 11/9/1973 - |
| 16-23-216-014-0000 16-15-412-029-0000 16-14-318-028-0000 16-22-226-033-0000 16-24-328-040-0000 16-23-102-001-0000 16-22-217-011-0000 16-22-213-017-0000 16-22-200-023-0000 16-14-403-020-0000 16-14-366-037-0000 16-14-306-027-0000 16-23-214-032-0000 16-23-214-032-0000 16-23-214-032-0000 | 1445 S ST LOUIS AVE 4031 W FIFTH AVE 914 SINDEPENDENCE BLVD 1532 S KEELER AVE 3714 W ROOSEVELT RD 1437 S TRUMBULL AVE 3859 W ROOSEVELT RD 1340 S KARLOV AVE 4025 W 16TH ST 1249 S KOSTNER AVE 3232 W FLOURNOY ST 3924 W REXINGTON ST 3555 W DOUGLAS BLVD 1516 S KENNETH AVE | Owned by City - | RT-4 RM-5 RT-4 C1-2 RT-4 B3-2 RT-4 B3-2 RT-4 C1-2 RT-4 RT-4 | 24 WEST GARFIELD PARK 24 WEST GARFIELD PARK 24 NORTH LAWNDALE 24 WEST GARFIELD PARK 24 NORTH LAWNDALE 24 NORTH LAWNDALE 24 NORTH LAWNDALE 24 NORTH LAWNDALE 26 NORTH LAWNDALE 27 NORTH LAWNDALE 28 NORTH LAWNDALE | Unverified - Unverified - Partially Verified - Partially Verified - Partially Verified - Partially Verified - Unverified - Partially Verified - Partially Verified - Unverified - Unverified - Unverified - Unverified - Unverified - Partially Verified - Partially Verified - Partially Verified - Partially Verified - | - 10/4/1984 - 8/22/1977 - - 4/3/1984 - |
| 16-23-216-014-0000 16-15-412-029-0000 16-14-318-028-0000 16-22-226-033-0000 16-14-328-040-0000 16-23-107-011-0000 16-23-107-001-0000 16-22-213-017-0000 16-22-200-023-0000 16-14-403-020-0000 16-14-306-034-0000 16-14-306-027-0000 16-23-214-032-0000 16-23-214-032-0000 16-23-214-032-0000 16-23-214-032-0000 16-23-214-032-0000 16-23-400-064-0000 | 1445 S ST LOUIS AVE 4031 W FIFTH AVE 914 SINDEPENDENCE BLVD 1532 S KEELER AVE 3714 W ROOSEVELT RD 1437 S TRUMBULL AVE 3859 W ROOSEVELT RD 1340 S KARLOV AVE 4025 W 16TH ST 1249 S KOSTNER AVE 3232 W FLOURNOY ST 9324 W ROOSEVELT RD 3842 W LEXINGTON ST 3555 W DOUGLAS BLVD 1516 S KENNETH AVE 1654 S DRAKE AVE | Owned by City - | RT-4 RM-5 RT-4 C1-2 RT-4 B3-2 RT-4 B3-2 RT-4 C1-2 RT-4 RT-4 RT-4 | 24 WEST GARFIELD PARK 24 WEST GARFIELD PARK 24 NORTH LAWNDALE 24 EAST GARFIELD PARK 24 NORTH LAWNDALE 24 WEST GARFIELD PARK 24 NORTH LAWNDALE | Unverified - Unverified - Partially Verified - Unverified - Unverified - Unverified - Partially Verified - Unverified - Unverified - Partially Verified - Unverified - Unverified - Partially Verified - Unverified - | 10/4/1984 - 8/22/1977 - 4/3/1984 - 11/9/1973 - |
| 16-23-216-014-0000 16-15-412-029-0000 16-14-318-028-0000 16-22-226-033-0000 16-14-328-040-0000 16-23-217-011-0000 16-22-213-017-0000 16-22-407-001-0000 16-22-00002 16-14-403-020-0000 16-14-326-034-0000 16-14-326-034-0000 16-22-210-0000 16-22-210-0000 16-22-210-0000 16-22-210-0000 16-22-210-0000 16-22-210-0000 16-22-210-0000 16-22-210-0000 16-22-210-0000 16-23-210-0000 16-23-210-0000 | 1445 S ST LOUIS AVE 4031 W FIFTH AVE 914 SINDEPENDENCE BLVD 1532 S KEELER AVE 3714 W ROOSEVELT RD 1437 S TRUMBULL AVE 3859 W ROOSEVELT RD 1340 S KARLOV AVE 4025 W 16TH ST 1249 S KOSTNER AVE 3232 W FLOURNOY ST 3924 W ROOSEVELT RD 3842 W LEXINGTON ST 3555 W DOUGLAS BLVD 1516 S KENNETH AVE 1654 S DRAKE AVE 4312 W 14TH ST | Owned by City | RT-4 RM-5 RT-4 C1-2 RT-4 B3-2 RT-4 RT-4 C1-2 RT-4 RT-4 RT-4 RT-4 RT-4 | 24 WEST GARFIELD PARK 24 WEST GARFIELD PARK 24 NORTH LAWNDALE 24 RORTH LAWNDALE 24 EAST GARFIELD PARK 24 NORTH LAWNDALE 24 WEST GARFIELD PARK 24 NORTH LAWNDALE | Unverified - Unverified - Partially Verified - Partially Verified - Partially Verified - Partially Verified - Unverified - Partially Verified - Unverified - Unverified - Unverified - Unverified - Unverified - Partially Verified Unverified - Partially Verified Partially Verified Partially Verified Partially Verified | 10/4/1984 - 8/22/1977 - 4/3/1984 - 11/9/1973 - 9/19/1980 - 10/4/1976 - |
| 16-23-216-014-0000 16-15-412-029-0000 16-14-318-028-0000 16-22-226-033-0000 16-24-328-040-0000 16-23-102-001-0000 16-22-17-011-0000 16-22-107-00000 16-22-200-023-0000 16-14-403-020-0000 16-14-306-027-0000 16-13-308-027-0000 16-23-314-032-0000 16-23-314-032-0000 16-23-314-032-0000 16-23-314-032-0000 16-23-300-064-0000 16-23-300-064-0000 16-23-300-064-0000 16-23-300-0000 16-13-308-027-0000 | 1445 S ST LOUIS AVE 4031 W FIFTH AVE 914 SINDEPENDENCE BLVD 1532 S KEELER AVE 3714 W ROOSEVELT RD 1437 S TRUMBULL AVE 3859 W ROOSEVELT RD 1340 S KARLOV AVE 4025 W 16TH ST 1249 S KOSTNER AVE 3232 W FLOURNOY ST 3924 W ROOSEVELT RD 3842 W LEXINGTON ST 3555 W DOUGLAS BLVD 1516 S KENNETH AVE 1654 S DRAKE AVE 4312 W 14TH ST 43107 W LEXINGTON ST | Owned by City - | RT-4 RM-5 RT-4 C1-2 RT-4 B3-2 RT-4 B3-2 RT-4 C1-2 RT-4 RT-4 RT-4 RT-4 | 24 WEST GARFIELD PARK 24 WEST GARFIELD PARK 24 NORTH LAWNDALE 24 RORTH LAWNDALE 24 EAST GARFIELD PARK | Unverified - Unverified - Partially Verified - Unverified - Unverified - Unverified - Unverified - Partially Verified - | 10/4/1984 - 8/22/1977 - 4/3/1984 - 11/9/1973 - 9/19/1980 - 10/4/1976 - 1/28/1976 - |
| 16-23-216-014-0000 16-15-412-029-0000 16-14-318-028-0000 16-22-226-033-0000 16-14-328-040-0000 16-23-107-011-0000 16-23-107-001-0000 16-22-213-017-0000 16-22-200-023-0000 16-14-403-020-0000 16-14-306-027-0000 16-23-214-032-0000 16-22-209-032-0000 16-22-209-032-0000 16-23-308-027-0000 16-23-308-027-0000 16-23-308-027-0000 16-23-308-027-0000 16-23-308-027-0000 16-23-308-027-0000 16-23-308-027-0000 16-23-308-027-0000 16-23-308-027-0000 | 1445 S ST LOUIS AVE 4031 W FIFTH AVE 914 SINDEPENDENCE BLVD 1532 S KEELER AVE 3714 W ROOSEVELT RD 1437 S TRUMBULL AVE 3859 W ROOSEVELT RD 1340 S KARLOV AVE 4025 W 16TH ST 1249 S KOSTNER AVE 3232 W FLOURNOY ST 3924 W ROOSEVELT RD 3842 W LEXINGTON ST 3555 W DOUGLAS BLVD 1516 S KENNETH AVE 1654 S DRAKE AVE 4312 W 14TH ST 3107 W LEXINGTON ST 1816 S FULLASKI RD | Owned by City | RT-4 RM-5 RT-4 C1-2 RT-4 B3-2 RT-4 B3-2 RT-4 RT-4 RT-4 RT-4 RT-4 RT-4 RT-4 RT-4 | 24 WEST GARFIELD PARK 24 WEST GARFIELD PARK 24 NORTH LAWNDALE 24 EAST GARFIELD PARK 24 NORTH LAWNDALE 24 WEST GARFIELD PARK 24 NORTH LAWNDALE | Unverified - Unverified - Partially Verified - Unverified - Unverified - Unverified - Unverified - Partially Verified - | 10/4/1984 - 8/22/1977 - 4/3/1984 - 11/9/1973 - 9/19/1980 - 10/4/1976 - 1/28/1976 - 1/23/1975 - |
| 16-23-216-014-0000 16-15-412-029-0000 16-14-318-028-0000 16-22-226-033-0000 16-24-328-040-0000 16-23-102-001-0000 16-22-17-011-0000 16-22-107-00000 16-22-200-023-0000 16-14-403-020-0000 16-14-306-027-0000 16-13-308-027-0000 16-23-314-032-0000 16-23-314-032-0000 16-23-314-032-0000 16-23-314-032-0000 16-23-300-064-0000 16-23-300-064-0000 16-23-300-064-0000 16-23-300-0000 16-13-308-027-0000 | 1445 S ST LOUIS AVE 4031 W FIFTH AVE 914 SINDEPENDENCE BLVD 1532 S KEELER AVE 3714 W ROOSEVELT RD 1437 S TRUMBULL AVE 3859 W ROOSEVELT RD 1340 S KARLOV AVE 4025 W 16TH ST 1249 S KOSTNER AVE 3232 W FLOURNOY ST 3924 W ROOSEVELT RD 3842 W LEXINGTON ST 3555 W DOUGLAS BLVD 1516 S KENNETH AVE 1654 S DRAKE AVE 4312 W 14TH ST 43107 W LEXINGTON ST | Owned by City | RT-4 RM-5 RT-4 C1-2 RT-4 B3-2 RT-4 B3-2 RT-4 C1-2 RT-4 RT-4 RT-4 RT-4 | 24 WEST GARFIELD PARK 24 WEST GARFIELD PARK 24 NORTH LAWNDALE 24 RORTH LAWNDALE 24 EAST GARFIELD PARK | Unverified - Unverified - Partially Verified - Unverified - Unverified - Unverified - Unverified - Partially Verified - | 10/4/1984 - 8/22/1977 - 4/3/1984 - 11/9/1973 - 9/19/1980 - 10/4/1976 - 1/28/1975 - 1/28/1975 - 10/30/1980 - |
| 16-23-216-014-0000 16-15-412-029-0000 16-14-318-028-0000 16-22-226-033-0000 16-24-328-040-0000 16-23-217-011-0000 16-23-102-001-0000 16-22-213-017-00000 16-22-200-023-0000 16-14-403-020-0000 16-14-326-034-0000 16-14-326-034-0000 16-23-214-032-0000 16-23-214-032-0000 16-23-214-032-0000 16-23-214-032-0000 16-23-3400-064-0000 16-23-3400-064-0000 16-22-213-038-027-0000 16-23-310-032-00000 16-23-310-032-00000 16-23-3110-032-00000 16-23-2110-032-00000 16-23-2110-032-00000 | 1445 S ST LOUIS AVE 4031 W FIFTH AVE 914 SINDEPENDENCE BLVD 1532 S KEELER AVE 3714 W ROOSEVELT RD 1340 S KARLOV AVE 4025 W 16TH ST 1249 S KOSTNER AVE 3232 W FLOURNOY ST 3924 W ROOSEVELT RD 3859 W OOGSEVELT RD 1340 S KARLOV AVE 4025 W 16TH ST 1249 S KOSTNER AVE 3232 W FLOURNOY ST 3924 W ROOSEVELT RD 3842 W LEXINGTON ST 3555 W DOUGLAS BLVD 1516 S KENNETH AVE 1654 S DRAKE AVE 4312 W 14TH ST 3107 W LEXINGTON ST 1816 S PULASKI RD 1340 S INDEPENDENCE BLVD | Owned by City | RT-4 RM-5 RT-4 C1-2 RT-4 B3-2 RT-4 RT-4 C1-2 RT-4 RT-4 RT-4 RT-4 RT-4 RT-4 | 24 WEST GARFIELD PARK 24 WEST GARFIELD PARK 24 NORTH LAWNDALE 24 EAST GARFIELD PARK 24 NORTH LAWNDALE 24 WEST GARFIELD PARK 24 NORTH LAWNDALE | Unverified - Unverified - Partially Verified - Partially Verified - Partially Verified - Partially Verified - Unverified - Partially Verified - Unverified - Unverified - Unverified - Unverified - Unverified - Partially Verified - | 10/4/1984 - 8/22/1977 - 4/3/1984 - 11/9/1973 - 9/19/1980 - 10/4/1976 - 1/28/1976 - 1/23/1975 - |
| 16-23-216-014-0000 16-15-412-029-0000 16-14-318-028-0000 16-22-226-033-0000 16-14-328-040-0000 16-23-107-011-0000 16-23-102-001-0000 16-22-3103-0000 16-14-326-030-0000 16-14-326-034-0000 16-14-403-020-0000 16-14-326-034-0000 16-13-308-027-0000 16-23-116-024-0000 16-23-116-024-0000 16-23-116-024-0000 16-23-116-024-0000 16-23-116-024-0000 16-23-116-024-0000 16-23-116-024-0000 16-23-116-024-0000 16-23-116-024-0000 16-23-116-024-0000 16-23-116-024-0000 16-23-116-024-0000 16-23-116-024-0000 | 1445 S ST LOUIS AVE 4031 W FIFTH AVE 914 SINDEPENDENCE BLVD 1532 S KEELER AVE 3714 W ROOSEVELT RD 1437 S TRUMBULL AVE 3859 W ROOSEVELT RD 1340 S KARLOV AVE 4025 W 16TH ST 1249 S KOSTNER AVE 3232 W FLOURNOY ST 3924 W ROOSEVELT RD 3842 W LEXINGTON ST 3555 W DOUGLAS BLVD 1516 S KENNETH AVE 4312 W 14TH ST 3107 W LEXINGTON ST 1816 S POLLASKI RD 1340 S INDEPENDENCE BLVD 1540 S INDEPENDENCE BLVD | Owned by City | RT-4 RM-5 RT-4 C1-2 RT-4 B3-2 RT-4 B3-2 RT-4 RT-4 RT-4 RT-4 RT-4 RT-4 RT-4 RT-4 | 24 WEST GARFIELD PARK 24 WEST GARFIELD PARK 24 NORTH LAWNDALE 24 EAST GARFIELD PARK 24 NORTH LAWNDALE 24 WEST GARFIELD PARK 24 NORTH LAWNDALE | Unverified - Unverified - Partially Verified - Unverified - Unverified - Unverified - Unverified - Partially Verified - | 10/4/1984 - 8/22/1977 - 4/3/1984 - 11/9/1973 - 9/19/1980 - 10/4/1976 - 1/28/1975 - 1/28/1975 - 10/30/1980 - |
| 16-23-216-014-0000 16-15-412-029-0000 16-14-318-028-0000 16-22-226-033-0000 16-14-328-040-0000 16-23-107-011-0000 16-23-107-001-0000 16-22-213-017-0000 16-22-200-023-0000 16-14-403-020-0000 16-14-306-027-0000 16-22-214-032-0000 16-22-214-032-0000 16-23-214-032-0000 16-23-214-032-0000 16-23-310-032-0000 16-23-310-032-0000 16-23-310-032-0000 16-23-310-032-0000 16-22-413-028-0000 16-22-216-03-0000 16-22-115-03-0000 16-23-110-032-0000 16-23-110-032-0000 16-23-110-032-0000 16-23-215-03-0000 | 1445 S ST LOUIS AVE 4031 W FIFTH AVE 914 SINDEPENDENCE BLVD 1532 S KEELER AVE 3714 W ROOSEVELT RD 1437 S TRUMBULL AVE 3859 W ROOSEVELT RD 1340 S KARLOV AVE 4025 W 16TH ST 1249 S KOSTNER AVE 3232 W FLOURNOY ST 3924 W ROOSEVELT RD 3842 W LEXINGTON ST 3555 W DOUGLAS BLVD 1516 S KENNETH AVE 1654 S DRAKE AVE 4312 W 14TH ST 3107 W LEXINGTON ST 1816 S PULASKIR RD 1340 S INDEPENDENCE BLVD 1510 S KEELER AVE 31510 Y LOUASKIR RD 1340 S INDEPENDENCE BLVD 1510 S KEELER AVE 3517 W DOUGLAS BLVD | Owned by City | RT-4 RM-5 RT-4 C1-2 RT-4 B3-2 RT-4 B3-2 RT-4 RT-4 RT-4 RT-4 RT-4 RT-4 RT-4 RT-4 | 24 WEST GARFIELD PARK 24 WEST GARFIELD PARK 24 NORTH LAWNDALE 24 FAST GARFIELD PARK 24 NORTH LAWNDALE 26 NORTH LAWNDALE 26 NORTH LAWNDALE 27 NORTH LAWNDALE 28 NORTH LAWNDALE 28 NORTH LAWNDALE | Unverified - Unverified - Partially Verified - Unverified - Unverified - Unverified - Partially Verified - | 10/4/1984 - 8/22/1977 - 4/3/1984 - 11/9/1973 - 9/19/1980 - 10/4/1976 - 1/28/1976 - 1/23/1975 - 10/30/1980 - 11/15/1978 - |
| 16-23-216-014-0000 16-15-412-029-0000 16-14-318-028-0000 16-22-226-033-0000 16-14-328-040-0000 16-23-31-02-001-0000 16-23-3102-001-0000 16-22-213-017-0000 16-22-213-017-0000 16-14-403-020-0000 16-14-326-034-0000 16-14-326-034-0000 16-14-326-034-0000 16-23-214-04-030-0000 16-23-101-032-0000 16-23-101-032-0000 16-23-11-032-0000 16-23-11-032-0000 16-23-11-032-0000 16-23-215-003-0000 16-23-215-003-0000 16-23-215-003-0000 16-23-215-003-0000 16-23-215-003-0000 | 1445 S ST LOUIS AVE 4031 W FIFTH AVE 914 SINDEPENDENCE BLVD 1532 S KEELER AVE 3714 W ROOSEVELT RD 1437 S TRUMBULL AVE 3859 W ROOSEVELT RD 1340 S KARLOV AVE 4025 W 15TH ST 1249 S KOSTNER AVE 3232 W FLOURNOY ST 3924 W ROOSEVELT RD 3842 W LEXINGTON ST 3555 W DOUGLAS BLVD 1516 S KENNETH AVE 1654 S DRAKE AVE 4312 W 14TH ST 3107 W LEXINGTON ST 1816 S PULASKI RD 1340 S INDEPENDENCE BLVD 1510 S KEELER AVE 1510 S KEELER AVE 3517 W DOUGLAS BLVD 1332 S INDEPENDENCE BLVD 1332 S INDEPENDENCE BLVD 1332 S INDEPENDENCE BLVD | Owned by City | RT-4 RM-5 RT-4 C1-2 RT-4 B3-2 RT-4 B3-2 RT-4 RT-4 RT-4 RT-4 RT-4 RT-4 RT-4 RT-4 | 24 WEST GARFIELD PARK 24 WEST GARFIELD PARK 24 NORTH LAWNDALE 24 EAST GARFIELD PARK 24 NORTH LAWNDALE 24 WEST GARFIELD PARK 24 NORTH LAWNDALE | Unverified - Unverified - Partially Verified - Unverified - Unverified - Unverified - Unverified - Unverified - Partially Verified - | 10/4/1984 - 8/22/1977 - 4/3/1984 - 11/9/1973 - 9/19/1980 - 10/4/1976 - 1/28/1976 - 1/23/1975 - 10/30/1980 - 11/15/1978 - |
| 16-23-216-014-0000 16-15-412-029-0000 16-14-318-028-0000 16-12-318-028-0000 16-14-328-040-0000 16-23-217-011-0000 16-23-102-001-0000 16-22-213-017-00000 16-22-213-017-00000 16-14-430-30000 16-14-430-30000 16-14-430-00000 16-14-326-034-0000 16-13-308-027-0000 16-23-214-0000 16-23-214-0000 16-23-214-0000 16-23-215-00000 16-23-215-00000 16-23-215-00000 16-23-215-00000 16-23-215-000000 16-23-215-00000000000000000000000000000000000 | 1445 S ST LOUIS AVE 4031 W FIFTH AVE 914 SINDEPENDENCE BLVD 1532 S KEELER AVE 3714 W ROOSEVELT RD 1437 S TRUMBULL AVE 3859 W ROOSEVELT RD 1340 S KARLOV AVE 4025 W 16TH ST 1249 S KOSTNER AVE 3232 W FLOURNOY ST 3924 W ROOSEVELT RD 3842 W LEXINGTON ST 3555 W DOUGLAS BLVD 1516 S KENNETH AVE 1654 S DRAKE AVE 4312 W 14TH ST 3107 W LEXINGTON ST 1816 S PULASKI RD 1405 S INDEPENDENCE BLVD 1510 S KEELER AVE 3517 W DOUGLAS BLVD 1532 S INDEPENDENCE BLVD 1532 S INDEPENDENCE BLVD 1432 S PULASKI RD | Owned by City | RT-4 RM-5 RT-4 C1-2 RT-4 B3-2 RT-4 B3-2 RT-4 RT-4 RT-4 RT-4 RT-4 RT-4 RT-4 RT-4 | 24 WEST GARFIELD PARK 24 WEST GARFIELD PARK 24 NORTH LAWNDALE 24 EAST GARFIELD PARK 24 NORTH LAWNDALE | Unverified - Unverified - Partially Verified - Unverified - Unverified - Unverified - Unverified - Unverified - Partially Verified - | 10/4/1984 - 8/22/1977 - 4/3/1984 - 11/9/1973 - 9/19/1980 - 10/4/1976 - 1/28/1976 - 1/23/1975 - 10/30/1980 - 11/15/1978 - |
| 16-23-216-014-0000 16-15-412-029-0000 16-14-318-028-0000 16-24-226-033-0000 16-14-328-040-0000 16-23-217-011-0000 16-23-102-001-0000 16-22-213-017-0000 16-22-200-023-0000 16-14-403-020-0000 16-14-306-027-0000 16-23-214-032-0000 16-23-214-032-0000 16-23-214-032-0000 16-23-214-032-0000 16-23-214-032-0000 16-23-215-032-0000 16-23-215-033-0000 16-23-215-033-0000 16-23-215-033-0000 16-23-215-033-0000 16-23-215-033-0000 16-23-215-033-0000 16-23-215-033-0000 16-23-215-033-0000 16-23-215-033-0000 16-23-215-033-0000 16-23-215-033-0000 16-23-215-033-0000 16-23-215-033-0000 16-23-215-033-0000 16-23-215-033-0000 16-23-215-033-0000 16-23-215-033-0000 | 1445 S ST LOUIS AVE 4031 W FIFTH AVE 914 SINDEPENDENCE BLVD 1532 S KEELER AVE 3714 W ROOSEVELT RD 1437 S TRUMBULL AVE 3859 W ROOSEVELT RD 1340 S KARLOV AVE 4025 W 16TH ST 1249 S KOSTNER AVE 3232 W FLOURNOY ST 3924 W ROOSEVELT RD 3842 W LEXINGTON ST 3555 W DOUGLAS BLVD 1516 S KENNETH AVE 4312 W 14TH ST 3107 W LEXINGTON ST 1816 S PULASKI RD 1340 S INDEPENDENCE BLVD 1510 S KEELER AVE 3317 W DOUGLAS BLVD 1332 S INDEPENDENCE BLVD 1332 S INDEPENDENCE BLVD 1332 S INDEPENDENCE BLVD 1332 S INDEPENDENCE BLVD 1335 S TRUMBULL AVE 1337 S KOMENSKY AVE 1409 S KENNETH AVE | Owned by City | RT-4 RM-5 RT-4 C1-2 RT-4 B3-2 RT-4 B3-2 RT-4 RT-4 RT-4 RT-4 RT-4 RT-4 RT-4 RT-4 | 24 WEST GARFIELD PARK 24 WEST GARFIELD PARK 24 NORTH LAWNDALE 24 PORTH LAWNDALE 24 NORTH LAWNDALE | Unverified - Unverified - Partially Verified - Unverified - Unverified - Unverified - Unverified - Partially Verified - | 10/4/1984 - 8/22/1977 - 4/3/1984 - 11/9/1973 - 9/19/1980 - 10/4/1976 - 1/28/1976 - 1/23/1975 - 10/30/1980 - 11/15/1978 - |
| 16-23-216-014-0000 16-13-412-029-0000 16-14-318-028-0000 16-22-226-033-0000 16-14-328-040-0000 16-23-102-001-0000 16-23-102-001-0000 16-22-213-017-0000 16-22-213-017-0000 16-22-200-023-0000 16-14-306-034-0000 16-14-306-034-0000 16-23-214-032-0000 16-23-214-032-0000 16-23-214-032-0000 16-23-214-032-0000 16-23-215-030000 16-23-110-032-0000 16-23-110-032-0000 16-23-215-030000 16-23-215-030000 16-23-215-030000 16-23-215-030000 16-23-215-030000 16-23-215-030000 16-23-215-030000 16-23-215-030000 16-23-215-030000 16-23-215-030000 16-23-215-030000 16-23-215-030000 16-23-215-030000 16-23-215-030000 16-23-215-030000 16-23-215-030000 16-23-215-030000 | 1445 S ST LOUIS AVE 4031 W FIFTH AVE 914 SINDEPENDENCE BLVD 1532 S KEELER AVE 3714 W ROOSEVELT RD 1437 S TRUMBULL AVE 3859 W ROOSEVELT RD 1340 S KARLOV AVE 4025 W 16TH ST 1249 S KOSTNER AVE 3232 W FLOURNOY ST 3924 W ROOSEVELT RD 3842 W LEXINGTON ST 3555 W DOUGLAS BLVD 1516 S KENNETH AVE 1654 S DRAKE AVE 4312 W 14TH ST 3107 W LEXINGTON ST 1816 S PULASKI RD 1340 S INDEPENDENCE BLVD 1332 S TRUMBULL AVE 1337 S KOMENSKY AVE 1409 S KENNETH AVE 1409 S KENNETH AVE | Owned by City | RT-4 RM-5 RT-4 C1-2 RT-4 B3-2 RT-4 RT-4 RT-4 RT-4 RT-4 RT-4 RT-4 RT-4 | 24 WEST GARFIELD PARK 24 WEST GARFIELD PARK 24 NORTH LAWNDALE 24 EAST GARFIELD PARK 24 NORTH LAWNDALE | Unverified - Unverified - Partially Verified - Unverified - Unverified - Unverified - Partially Verified - | 10/4/1984 - 8/22/1977 - 4/3/1984 - 11/9/1973 - 9/19/1980 - 10/4/1976 - 1/28/1976 - 1/23/1975 - 10/30/1980 - 11/15/1978 - 9/1/1989 - |
| 16-23-216-014-0000 16-15-412-029-0000 16-14-318-028-0000 16-12-318-028-0000 16-14-328-040-0000 16-23-217-011-0000 16-23-102-001-0000 16-22-213-017-00000 16-22-213-017-00000 16-14-430-30000 16-14-430-30000 16-14-326-034-0000 16-14-326-034-0000 16-23-214-0000 16-23-214-0000 16-23-214-0000 16-23-215-013-0000 16-23-215-013-0000 16-23-215-013-0000 16-23-215-013-0000 16-23-215-013-0000 16-23-215-013-0000 16-23-215-013-0000 16-23-215-013-0000 16-23-215-013-0000 16-23-215-013-0000 16-23-215-013-0000 16-23-215-013-0000 16-23-215-013-0000 16-23-215-013-0000 16-23-215-013-0000 16-23-215-013-0000 16-23-215-013-00000 16-23-115-030-0000 16-22-115-030-0000 16-22-115-030-0000 | 1445 S ST LOUIS AVE 4031 W FIFTH AVE 914 SINDEPENDENCE BLVD 1532 S KEELER AVE 3714 W ROOSEVELT RD 1437 S TRUMBULL AVE 3859 W ROOSEVELT RD 1340 S KARLOV AVE 4025 W 16TH ST 1249 S KOSTNER AVE 3232 W FLOURNOY ST 3924 W ROOSEVELT RD 3842 W LEXINGTON ST 3555 W DOUGLAS BLVD 1516 S KENNETH AVE 1654 S DRAKE AVE 4312 W 14TH ST 3107 W LEXINGTON ST 1816 S PULASKI RD 1340 S INDEPENDENCE BLVD 1510 S KEELER AVE 3517 W DOUGLAS BLVD 1332 S INDEPENDENCE BLVD 1432 S PULASKI RD 1550 S TRUMBULL AVE 1337 S KOMENSKY AVE 1409 S KENNETH AVE 1409 S KENNETH AVE 1534 S KILBOURN AVE 1534 S KILBOURN AVE | Owned by City | RT-4 RM-5 RT-4 C1-2 RT-4 B3-2 RT-4 B3-2 RT-4 RT-4 RT-4 RT-4 RT-4 RT-4 RT-4 RT-4 | 24 WEST GARFIELD PARK 24 WEST GARFIELD PARK 24 NORTH LAWNDALE 24 EAST GARFIELD PARK 24 NORTH LAWNDALE | Unverified - Unverified - Partially Verified - Unverified - Unverified - Unverified - Unverified - Unverified - Partially Verified - Unverified - Partially Verified - Unverified - Partially Verified - | 10/4/1984 - 8/22/1977 - 4/3/1984 - 11/9/1973 - 9/19/1980 - 10/4/1976 - 1/28/1976 - 1/23/1975 - 10/30/1980 - 11/15/1978 - |
| 16-23-216-014-0000 16-15-412-029-0000 16-14-318-028-0000 16-24-226-033-0000 16-14-328-040-0000 16-23-217-011-0000 16-23-102-001-0000 16-22-213-017-0000 16-22-200-023-0000 16-14-403-020-0000 16-14-36-034-0000 16-14-36-034-0000 16-23-214-032-0000 16-23-214-032-0000 16-23-214-032-0000 16-23-214-032-0000 16-23-214-032-0000 16-23-116-024-0000 16-23-15-030-0000 16-23-215-033-0000 16-23-215-033-0000 16-23-215-033-0000 16-23-215-033-0000 16-23-215-030-0000 16-22-215-030-0000 16-22-215-030-0000 16-22-215-030-0000 16-22-215-030-0000 16-22-215-030-0000 16-22-215-030-0000 16-22-215-030-0000 16-22-215-030-0000 16-22-215-030-0000 16-22-215-030-0000 16-22-215-030-0000 16-22-215-030-0000 16-22-215-030-0000 16-22-215-030-0000 16-22-215-030-0000 16-22-215-030-0000 16-22-2110-030-0000 | 1445 S ST LOUIS AVE 4031 W FIFTH AVE 914 SINDEPENDENCE BLVD 1532 S KEELER AVE 3714 W ROOSEVELT RD 1437 S TRUMBULL AVE 3859 W ROOSEVELT RD 1340 S KARLOV AVE 4025 W 16TH ST 1249 S KOSTNER AVE 3232 W FLOURNOY ST 3924 W ROOSEVELT RD 3842 W FLOURNOY ST 3924 W ROOSEVELT RD 3842 W LEXINGTON ST 3555 W DOUGLAS BLVD 1516 S KENNETH AVE 1654 S DRAKE AVE 4312 W 14TH ST 13107 W LEXINGTON ST 1816 S PULASKI RD 1340 S INDEPENDENCE BLVD 1510 S KEELER AVE 3517 W DOUGLAS BLVD 1332 S INDEPENDENCE BLVD 1332 S INDEPENDENCE BLVD 1432 S PULASKI RD 1550 S TRUMBULL AVE 1337 S KOMENSKY AVE 1409 S KENNETH AVE 1534 S KILBOURN AVE 1346 S KEELER AVE 1546 S KENLETH AVE 1548 S KENNETH AVE 1548 S KENNETH AVE 1548 S KENNETH AVE 1548 S KENNETH AVE 1548 S KEILER AVE 4008 W TAYLOR ST | Owned by City | RT-4 RM-5 RT-4 C1-2 RT-4 B3-2 RT-4 RT-4 RT-4 RT-4 RT-4 RT-4 RT-4 RT-4 | 24 WEST GARFIELD PARK 24 WEST GARFIELD PARK 24 NORTH LAWNDALE 25 NORTH LAWNDALE 26 NORTH LAWNDALE 27 NORTH LAWNDALE 28 NORTH LAWNDALE 28 NORTH LAWNDALE 29 NORTH LAWNDALE 20 NORTH LAWNDALE 24 NORTH LAWNDALE 25 NORTH LAWNDALE 26 NORTH LAWNDALE 27 NORTH LAWNDALE 28 NORTH LAWNDALE 29 NORTH LAWNDALE 20 NORTH LAWNDALE 21 NORTH LAWNDALE 21 NORTH LAWNDALE 22 NORTH LAWNDALE 24 NORTH LAWNDALE 25 NORTH LAWNDALE 26 NORTH LAWNDALE 27 NORTH LAWNDALE 27 NORTH LAWNDALE 27 NORTH LAWNDALE 28 NORTH LAWNDALE 29 NORTH LAWNDALE 20 NORTH LAWNDALE 20 NORTH LAWNDALE 20 NORTH LAWNDALE 20 NORTH LAWNDALE 21 NORTH LAWNDALE 24 NORTH LAWNDALE 25 NORTH LAWNDALE 26 NORTH LAWNDALE 27 NORTH LAWNDALE 27 NORTH LAWNDALE 27 NORTH LAWNDALE 27 NORTH LAWNDALE 28 NORTH LAWNDALE 27 N | Unverified - Unverified - Partially Verified - Unverified - Unverified - Unverified - Partially Verified - Unverified - Partially Verified - Unverified - Partially Verified - Unverified - Partially Verified - Unverified - Partially Verified - | 10/4/1984 - 8/22/1977 - 4/3/1984 - 11/9/1973 - 9/19/1980 - 10/4/1976 - 1/28/1976 - 1/23/1975 - 10/30/1980 - 11/15/1978 - 9/1/1989 - |
| 16-23-216-014-0000 16-15-412-029-0000 16-14-318-028-0000 16-22-226-033-0000 16-14-328-040-0000 16-23-102-001-0000 16-23-102-001-0000 16-22-3103-0000 16-22-407-001-0000 16-22-200-023-0000 16-14-303-020-0000 16-14-326-034-0000 16-14-326-034-0000 16-13-308-027-0000 16-23-101-032-0000 16-23-101-032-0000 16-23-110-032-0000 16-23-110-032-0000 16-23-110-032-0000 16-23-110-032-0000 16-23-110-032-0000 16-23-110-032-0000 16-23-110-032-0000 16-23-110-032-0000 16-23-110-032-0000 16-23-110-032-0000 16-23-110-032-0000 16-23-110-032-0000 16-23-110-032-0000 16-23-110-032-0000 16-23-111-032-0000 16-23-111-032-0000 16-23-111-032-0000 16-23-111-032-0000 16-23-111-032-0000 16-23-111-032-0000 16-23-111-032-0000 16-23-111-032-0000 16-23-111-032-0000 16-23-111-032-0000 16-23-111-032-0000 16-23-111-032-0000 16-23-111-032-0000 | 1445 S ST LOUIS AVE 4031 W FIFTH AVE 914 SINDEPENDENCE BLVD 1532 S KEELER AVE 3714 W ROOSEVELT RD 1437 S TRUMBULL AVE 3859 W ROOSEVELT RD 1340 S KARLOV AVE 4025 W 16TH ST 1249 S KOSTNER AVE 3232 W FLOURNOY ST 3924 W ROOSEVELT RD 3842 W LEXINGTON ST 3555 W DOUGLAS BLVD 1516 S KENNETH AVE 1654 S DRAKE AVE 4312 W 14TH ST 3107 W LEXINGTON ST 1816 S PULASKI RD 1340 S INDEPENDENCE BLVD 1530 S KEELER AVE 3517 W DOUGLAS BLVD 1332 S INDEPENDENCE BLVD 1332 S INDEPENDENCE BLVD 1332 S INDEPENDENCE BLVD 1333 S INDEPENDENCE BLVD 1335 S TRUMBULL AVE 1337 S KOMENSKY AVE 1409 S KENNETH AVE 1534 S KILBOURN AVE 1346 S KEELER AVE 1360 S KEELER AVE | Owned by City | RT-4 RM-5 RT-4 C1-2 RT-4 B3-2 RT-4 RT-4 RT-4 RT-4 RT-4 RT-4 RT-4 RT-4 | 24 WEST GARFIELD PARK 24 WEST GARFIELD PARK 24 NORTH LAWNDALE 25 NORTH LAWNDALE 26 NORTH LAWNDALE 27 NORTH LAWNDALE 28 NORTH LAWNDALE 28 NORTH LAWNDALE 29 NORTH LAWNDALE 24 NORTH LAWNDALE 24 NORTH LAWNDALE 25 NORTH LAWNDALE 26 NORTH LAWNDALE 27 NORTH LAWNDALE 28 NORTH LAWNDALE 28 NORTH LAWNDALE 29 NORTH LAWNDALE 24 NORTH LAWNDALE | Unverified - Unverified - Partially Verified - Unverified - Unverified - Unverified - Partially Verified - Unverified - Partially Verified - Unverified - Partially Verified - Unverified - Unverified - Partially Verified - Unverified - Partially Verified - Partially Verified - Unverified - Unverified - Unverified - Partially Verified - Partially Verified - Unverified - Unverified - Partially Verified - Partially Verified - Partially Verified - Unverified - | 10/4/1984 - 8/22/1977 - 4/3/1984 - 11/9/1973 - 9/19/1980 - 10/4/1976 - 1/28/1976 - 1/23/1975 - 10/30/1980 - 11/15/1978 - 9/1/1989 - |
| 16-23-216-014-0000 16-15-412-029-0000 16-14-318-028-0000 16-12-318-028-0000 16-14-328-040-0000 16-23-217-011-0000 16-23-102-001-0000 16-22-213-017-00000 16-22-213-017-00000 16-14-326-00000 16-14-326-00000 16-14-326-00000 16-13-308-027-0000 16-23-114-032-0000 16-23-114-032-0000 16-23-114-032-0000 16-23-116-024-0000 16-23-116-024-0000 16-23-116-024-0000 16-23-116-024-0000 16-23-116-024-0000 16-23-116-024-0000 16-23-116-024-0000 16-23-116-024-0000 16-23-116-032-0000 16-23-116-032-0000 16-23-116-030-0000 16-23-116-030-0000 16-23-116-030-0000 16-23-116-030-0000 16-23-116-030-0000 16-23-116-030-0000 16-23-116-030-0000 16-23-116-030-0000 16-23-116-030-0000 16-23-116-030-0000 16-23-116-030-0000 16-23-112-000000 16-23-112-000000 16-23-112-000000 16-23-112-0000000 16-23-112-00000000000000000000000000000000 | 1445 S ST LOUIS AVE 4031 W FIFTH AVE 914 SINDEPENDENCE BLVD 1532 S KEELER AVE 3714 W ROOSEVELT RD 1437 S TRUMBULL AVE 3859 W ROOSEVELT RD 1340 S KARLOV AVE 4025 W 16TH ST 1249 S KOSTNER AVE 3232 W FLOURNOY ST 3924 W ROOSEVELT RD 3842 W LEXINGTON ST 3555 W DOUGLAS BLVD 1516 S KENNETH AVE 1654 S DRAKE AVE 4312 W 14TH ST 3107 W LEXINGTON ST 1816 S PULASKI RD 1340 S INDEPENDENCE BLVD 1510 S KEELER AVE 3517 W DOUGLAS BLVD 1332 S INDEPENDENCE BLVD 1432 S PULASKI RD 1550 S TRUMBULL AVE 1337 S KOMENSKY AVE 1409 S KENNETH AVE 1534 S KILBOURN AVE 1346 S KEELER AVE 4008 W TAYLOR ST 1303 S LAWNDALE AVE | Owned by City | RT-4 RM-5 RT-4 C1-2 RT-4 B3-2 RT-4 B3-2 RT-4 RT-4 RT-4 RT-4 RT-4 RT-4 RT-4 RT-4 | 24 WEST GARFIELD PARK 24 WEST GARFIELD PARK 24 NORTH LAWNDALE 24 EAST GARFIELD PARK 24 NORTH LAWNDALE | Unverified - Unverified - Partially Verified - Unverified - Unverified - Unverified - Unverified - Partially Verified - Unverified - Partially Verified - Unverified - Partially Verified - Partially Verified - Partially Verified - Partially Verified - Unverified - | 10/4/1984 - 8/22/1977 - 4/3/1984 - 11/9/1973 - 10/4/1976 - 1/28/1976 - 1/28/1975 - 10/30/1980 - 11/15/1978 - 9/1/1989 - |
| 16-23-216-014-0000 16-15-412-029-0000 16-14-318-028-0000 16-24-226-033-0000 16-14-328-040-0000 16-23-217-011-0000 16-23-102-001-0000 16-22-213-017-0000 16-22-200-023-0000 16-14-403-020-0000 16-14-36-034-0000 16-14-36-034-0000 16-23-214-032-00000 16-23-214-032-00000 16-23-214-032-00000 16-23-214-032-00000 16-23-116-024-00000 16-23-215-030-00000 16-23-215-030-00000 16-23-215-030-00000 16-23-215-030-00000 16-23-215-030-00000 16-23-215-030-000000000000000000000000000000000 | 1445 S ST LOUIS AVE 4031 W FIFTH AVE 914 SINDEPENDENCE BLVD 1532 S KEELER AVE 3714 W ROOSEVELT RD 1437 S TRUMBULL AVE 3859 W ROOSEVELT RD 1340 S KARLOV AVE 4025 W 16TH ST 1249 S KOSTNER AVE 3232 W FLOURNOY ST 3924 W ROOSEVELT RD 3842 W LEXINGTON ST 3555 W DOUGLAS BLVD 1516 S KENNETH AVE 1654 S DRAKE AVE 4312 W 14TH ST 3107 W LEXINGTON ST 1816 S PULASKI RD 1340 S INDEPENDENCE BLVD 1510 S KEELER AVE 3517 W DOUGLAS BLVD 1332 S INDEPENDENCE BLVD 1332 S INDEPENDENCE BLVD 1332 S INDEPENDENCE BLVD 1435 S PULASKI RD 1550 S TRUMBULL AVE 1337 S KOMENSKY AVE 1409 S KENNETH AVE 1534 S KILBOURN AVE 1346 S KEELER AVE 3160 S TRUMBULL AVE 1534 S KILBOURN AVE 1346 S KEELER AVE 3160 S TRUMBULL AVE 1536 S KEELER AVE 317 S KOMENSKY AVE 1409 S KENNETH AVE 1534 S KILBOURN AVE 1346 S KEELER AVE 4008 W TAYLOR ST 1303 S LAWNDALE AVE 4533 W ROOSEVELT RD | Owned by City | RT-4 RM-5 RT-4 C1-2 RT-4 B3-2 RT-4 B3-2 RT-4 RT-4 RT-4 RT-4 RT-4 RT-4 RT-4 RT-4 | 24 WEST GARFIELD PARK 24 WEST GARFIELD PARK 24 NORTH LAWNDALE 26 AST GARFIELD PARK 27 NORTH LAWNDALE 28 NORTH LAWNDALE 29 NORTH LAWNDALE 24 NORTH LAWNDALE | Unverified - Unverified - Partially Verified - Unverified - Unverified - Unverified - Unverified - Partially Verified - Unverified - Partially Verified - Unverified - Unverified - Unverified - Unverified - Unverified - Partially Verified - Unverified - Unverified - Partially Verified - Unverified - Unverified - Unverified - Partially Verified - Unverified - Unverified - Partially Verified - | 10/4/1984 - 8/22/1977 - 4/3/1984 - 11/9/1973 - 9/19/1980 - 10/4/1976 - 1/28/1976 - 1/23/1975 - 10/30/1980 - 11/15/1978 - 9/1/1989 - |
| 16-23-216-014-0000 16-15-412-029-0000 16-14-318-028-0000 16-22-226-033-0000 16-14-328-040-0000 16-23-102-001-0000 16-23-102-001-0000 16-22-3103-0000 16-22-200-023-0000 16-14-326-034-0000 16-14-403-00000 16-14-326-034-0000 16-13-308-027-0000 16-23-101-0000 16-23-101-0000 16-23-101-0000 16-23-101-0000 16-23-101-0000 16-23-101-0000 16-23-101-0000 16-23-110-0000 16-23-110-0000 16-23-110-0000 16-23-110-0000 16-23-110-0000 16-23-110-0000 16-23-110-0000 16-23-110-0000 16-23-110-0000 16-23-110-0000 16-23-110-00000 16-23-110-00000 16-23-111-000000 16-23-111-000000 16-23-111-000000 16-23-112-000000 16-23-112-000000 16-23-112-0000000 16-23-112-00000000000000000000000000000000 | 1445 S ST LOUIS AVE 4031 W FIFTH AVE 914 SINDEPENDENCE BLVD 1532 S KEELER AVE 3714 W ROOSEVELT RD 1437 S TRUMBULL AVE 3859 W ROOSEVELT RD 1340 S KARLOV AVE 4025 W 16TH ST 1249 S KOSTNER AVE 2322 W FLOURNOY ST 3924 W ROOSEVELT RD 3842 W LEXINGTON ST 3555 W DOUGLAS BLVD 1516 S KENNETH AVE 1654 S DRAKE AVE 4312 W 14TH ST 3107 W LEXINGTON ST 1816 S PULASKI RD 1340 S INDEPENDENCE BLVD 1510 S KEELER AVE 1517 W DOUGLAS BLVD 1332 S INDEPENDENCE BLVD 1332 S INDEPENDENCE BLVD 1432 S PULASKI RD 1332 S INDEPENDENCE BLVD 1432 S PULASKI RD 1433 S KOMENSKY AVE 1409 S KENNETH AVE 1337 S KOMENSKY AVE 1409 S KENNETH AVE 1334 S KLIBOURN AVE 1346 S KEELER AVE 4008 W TAYLOR ST 1303 S LAWNDALE AVE 1507 S LAWNDALE AVE | Owned by City | RT-4 RM-5 RT-4 C1-2 RT-4 B3-2 RT-4 RT-4 RT-4 RT-4 RT-4 RT-4 RT-4 RT-4 | 24 WEST GARFIELD PARK 24 WEST GARFIELD PARK 24 WEST GARFIELD PARK 24 NORTH LAWNDALE 25 NORTH LAWNDALE 26 NORTH LAWNDALE 27 NORTH LAWNDALE 28 NORTH LAWNDALE | Unverified - Unverified - Partially Verified - Unverified - Unverified - Unverified - Partially Verified - Unverified - Partially Verified - | 10/4/1984 - 8/22/1977 - 4/3/1984 - 11/9/1973 - 9/19/1980 - 10/4/1976 - 1/28/1976 - 1/23/1975 - 10/30/1980 - 11/15/1978 - 9/1/1989 - 12/23/1987 - |
| 16-23-216-014-0000 16-15-412-029-0000 16-14-318-028-0000 16-12-318-028-0000 16-14-328-040-0000 16-22-226-033-0000 16-23-102-001-0000 16-22-110-010-0000 16-22-13-017-00000 16-22-200-023-0000 16-14-36-034-0000 16-14-36-034-0000 16-14-36-034-0000 16-14-36-034-0000 16-23-114-032-0000 16-23-110-032-0000 16-23-10-0000 16-23-10-0000 16-23-10-0000 16-23-110-032-0000 16-23-215-032-0000 16-23-215-032-0000 16-23-215-032-0000 16-23-110-032-0000 16-23-110-032-0000 16-23-110-032-0000 16-23-110-032-0000 16-23-110-032-0000 16-23-112-002-0000 16-23-112-002-0000 16-23-112-002-0000 16-23-112-002-0000 16-23-112-002-0000 16-23-112-002-0000 16-23-112-002-0000 16-23-112-002-0000 16-23-112-002-0000 16-23-112-002-0000 16-23-112-002-0000 16-23-112-002-0000 16-23-112-002-0000 16-23-112-002-0000 16-23-112-002-0000 16-23-112-002-0000 16-23-112-002-0000 16-23-112-002-0000 16-23-115-000000 16-23-115-000000 16-23-115-000000 | 1445 S ST LOUIS AVE 4031 W FIFTH AVE 914 SINDEPENDENCE BLVD 1532 S KEELER AVE 3714 W ROOSEVELT RD 1437 S TRUMBULL AVE 3859 W ROOSEVELT RD 1340 S KARLOV AVE 4025 W 16TH ST 1249 S KOSTNER AVE 3232 W FLOURNOY ST 3924 W ROOSEVELT RD 3842 W LEXINGTON ST 3555 W DOUGLAS BLVD 1516 S KENNETH AVE 1654 S DRAKE AVE 4312 W 14TH ST 3107 W LEXINGTON ST 1816 S PULASKI RD 1340 S INDEPENDENCE BLVD 1510 S KEELER AVE 3517 W DOUGLAS BLVD 1332 S INDEPENDENCE BLVD 1432 S PULASKI RD 1550 S TRUMBULL AVE 1337 S KOMENSKY AVE 1409 S KENNETH AVE 1534 S KILBOURN AVE 1534 S KILBOURN AVE 1346 S KEELER AVE 4008 W TAYLOR ST 1303 S LAWNDALE AVE 4353 W ROOSEVELT RD 1437 S DRAKE AVE | Owned by City | RT-4 RM-5 RT-4 C1-2 RT-4 B3-2 RT-4 B3-2 RT-4 RT-4 RT-4 RT-4 RT-4 RT-4 RT-4 RT-4 | 24 WEST GARFIELD PARK 24 WEST GARFIELD PARK 24 NORTH LAWNDALE 26 EAST GARFIELD PARK 27 NORTH LAWNDALE 28 WEST GARFIELD PARK 29 NORTH LAWNDALE 20 NORTH LAWNDALE 21 NORTH LAWNDALE 24 NORTH LAWNDALE 24 NORTH LAWNDALE 25 NORTH LAWNDALE 26 NORTH LAWNDALE 27 NORTH LAWNDALE 28 NORTH LAWNDALE 29 NORTH LAWNDALE 24 NORTH LAWNDALE 24 NORTH LAWNDALE 25 NORTH LAWNDALE 26 NORTH LAWNDALE 27 NORTH LAWNDALE 28 NORTH LAWNDALE 29 NORTH LAWNDALE 24 NORTH LAWNDALE 24 NORTH LAWNDALE 25 NORTH LAWNDALE 26 NORTH LAWNDALE 27 NORTH LAWNDALE 28 NORTH LAWNDALE 29 NORTH LAWNDALE 24 NORTH LAWNDALE 24 NORTH LAWNDALE 25 NORTH LAWNDALE 26 NORTH LAWNDALE 27 NORTH LAWNDALE 28 NORTH LAWNDALE 29 NORTH LAWNDALE 24 NORTH LAWNDALE 24 NORTH LAWNDALE 24 NORTH LAWNDALE 25 NORTH LAWNDALE 26 NORTH LAWNDALE 27 NORTH LAWNDALE 28 NORTH LAWNDALE 29 NORTH LAWNDALE 20 NORTH LAWNDALE 21 NORTH LAWNDALE 24 NORTH LAWNDALE 25 NORTH LAWNDALE 26 NORTH LAWNDALE 27 NORTH LAWNDALE 28 NORTH LAWNDALE 29 NORTH LAWNDALE 20 NORTH LAWNDALE 20 NORTH LAWNDALE | Unverified - Unverified - Partially Verified - Unverified - Unverified - Unverified - Partially Verified - Unverified - Partially Verified - Unverified - Partially Verified - Partially Verified - Unverified - Partially Verified - Unverified - Unverified - Unverified - Unverified - Unverified - Unverified - Partially Verified - | 10/4/1984 - 8/22/1977 - 4/3/1984 - 11/9/1973 - 10/4/1976 - 1/28/1976 - 1/28/1975 - 10/30/1980 - 11/15/1978 - 9/1/1989 - |
| 16-23-216-014-0000 16-15-412-029-0000 16-14-318-028-0000 16-24-226-033-0000 16-24-328-040-0000 16-23-217-011-0000 16-23-102-001-0000 16-22-213-017-0000 16-22-200-023-0000 16-14-403-020-0000 16-14-306-027-0000 16-14-306-027-0000 16-23-214-032-0000 16-23-214-032-0000 16-23-214-032-0000 16-23-214-032-0000 16-23-110-032-0000 16-23-110-032-0000 16-23-110-032-0000 16-23-215-030-0000 16-23-215-030-0000 16-23-215-030-0000 16-23-110-030-0000 16-23-110-030-0000 16-23-110-030-0000 16-23-110-030-0000 16-23-112-00000 16-23-112-00000 16-23-112-000000 16-23-112-000000 16-23-112-000000 16-23-112-000000 16-23-112-000000 16-23-112-000000 16-23-112-000000 16-23-112-0000000 16-23-112-00000000000000000000000000000000 | 1445 S ST LOUIS AVE 4031 W FIFTH AVE 914 SINDEPENDENCE BLVD 1532 S KEELER AVE 3714 W ROOSEVELT RD 1340 S KARLOV AVE 4025 W 16TH ST 1249 S KOSTNER AVE 3232 W FLOURNOY ST 3924 W ROOSEVELT RD 3842 W LEXINGTON ST 3924 W ROOSEVELT RD 3842 W LEXINGTON ST 3555 W DOUGLAS BLVD 1516 S KENNETH AVE 1654 S DRAKE AVE 4312 W 14TH ST 3107 W LEXINGTON ST 1816 S PULASKI RD 1340 S INDEPENDENCE BLVD 1510 S KEELER AVE 3517 W DOUGLAS BLVD 1332 S INDEPENDENCE BLVD 1332 S INDEPENDENCE BLVD 1332 S INDEPENDENCE BLVD 1335 S TRUMBULL AVE 1337 S KOMENSKY AVE 1409 S KENNETH AVE 1534 S KILBOURN AVE 1346 S KEELER AVE 4008 W TAYLOR ST 1303 S LAWNDALE AVE 4353 W ROOSEVELT RD 1437 S DRAKE AVE 4353 W ROOSEVELT RD 1437 S DRAKE AVE 4353 W ROOSEVELT RD 1437 S DRAKE AVE 4041 W 16TH ST 1610 S TRUMUBULL AVE | Owned by City | RT-4 RM-5 RT-4 C1-2 RT-4 B3-2 RT-4 RT-4 RT-4 RT-4 RT-4 RT-4 RT-4 RT-4 | 24 WEST GARFIELD PARK 24 WEST GARFIELD PARK 24 NORTH LAWNDALE | Unverified - Unverified - Partially Verified - Unverified - Unverified - Unverified - Unverified - Partially Verified - Unverified - Partially Verified - | 10/4/1984 - 8/22/1977 - 4/3/1984 - 11/9/1973 - 9/19/1980 - 10/4/1976 - 1/28/1976 - 1/23/1975 - 10/30/1980 - 11/15/1978 - 9/1/1989 - 12/23/1987 - |
| 16-23-216-014-0000 16-15-412-029-0000 16-14-318-028-0000 16-24-23-0000 16-24-328-040-0000 16-23-102-001-0000 16-23-102-001-0000 16-22-13-107-0000 16-22-200-023-0000 16-14-326-034-0000 16-14-326-034-0000 16-14-326-034-0000 16-14-326-034-0000 16-23-101-0000 16-23-101-0000 16-23-101-0000 16-23-101-0000 16-23-101-0000 16-23-101-0000 16-23-101-0000 16-23-101-0000 16-23-101-0000 16-23-101-0000 16-23-11-0000 16-23-11-0000 16-23-11-0000 16-23-11-00000 16-23-11-0000 16-23-11-0000 16-23-11-00000 16-23-11-00000 16-23-11-00000 16-23-11-000000 16-23-11-000000 16-23-11-000000 16-23-11-0000000 16-23-11-00000000 16-23-11-000000000000000000000000000000000 | 1445 S ST LOUIS AVE 4031 W FIFTH AVE 914 SINDEPENDENCE BLVD 1532 S KEELER AVE 3714 W ROOSEVELT RD 1437 S TRUMBULL AVE 3859 W ROOSEVELT RD 1340 S KARLOV AVE 4025 W 15TH ST 1249 S KOSTNER AVE 3232 W FLOURNOY ST 3924 W ROOSEVELT RD 3842 W LEXINGTON ST 3555 W DOUGLAS BLVD 1516 S KENNETH AVE 1654 S DRAKE AVE 4312 W 14TH ST 3107 W LEXINGTON ST 1816 S PULASKI RD 1340 S INDEPENDENCE BLVD 1510 S KEELER AVE 3137 S KOMENSKY AVE 1439 S PULASKI RD 1332 S INDEPENDENCE BLVD 1433 S PULASKI RD 1433 S INDEPENDENCE BLVD 1433 S PULASKI RD 1433 S INDEPENDENCE BLVD 1433 S PULASKI RD 1433 S NOBERNEY AVE 1409 S KENNETH AVE 1409 S KENNETH AVE 1334 S KLBOURN AVE 1346 S KEELER AVE 4008 W TAYLOR ST 1303 S LAWNDALE AVE 1507 S LAWNDALE AVE 1507 S LAWNDALE AVE 1437 S DRAKE AVE 4041 W 16TH ST 1610 S TRUMBULL AVE | Owned by City | RT-4 RM-5 RT-4 C1-2 RT-4 B3-2 RT-4 RT-4 RT-4 RT-4 RT-4 RT-4 RT-4 RT-4 | 24 WEST GARFIELD PARK 24 WEST GARFIELD PARK 24 WEST GARFIELD PARK 24 NORTH LAWNDALE 25 NORTH LAWNDALE 26 NORTH LAWNDALE 26 NORTH LAWNDALE 27 NORTH LAWNDALE 28 NORTH LAWNDALE 29 NORTH LAWNDALE 24 NORTH LAWNDALE 25 NORTH LAWNDALE 26 NORTH LAWNDALE 26 NORTH LAWNDALE 27 NORTH LAWNDALE 28 NORTH LAWNDALE 29 NORTH LAWNDALE 20 NORTH LAWNDALE 24 NORTH LAWNDALE 25 NORTH LAWNDALE 26 NORTH LAWNDALE 27 NORTH LAWNDALE 27 NORTH LAWNDALE 28 NORTH LAWNDALE 29 NORTH LAWNDALE 29 NORTH LAWNDALE 20 NORTH LAWNDALE 20 NORTH LAWNDALE 24 NORTH LAWNDALE 25 NORTH LAWNDALE 26 NORTH LAWNDALE 27 NORTH LAWNDALE 27 NORTH LAWNDALE 28 NORTH LAWNDALE 29 NORTH LAWNDALE 29 NORTH LAWNDALE 20 NORTH LAWNDALE 24 NORTH LAWNDALE 26 NORTH LAWNDALE 27 NORTH LAWNDALE | Unverified - Unverified - Partially Verified - Unverified - Unverified - Partially Verified - Unverified - Partially Verified - Partially Verified - Unverified - Partially Verified - | 10/4/1984 - 8/22/1977 - 4/3/1984 - 11/9/1973 - 9/19/1980 - 10/4/1976 - 1/28/1976 - 1/23/1975 - 10/30/1980 - 11/15/1978 - 9/1/1989 - 12/23/1987 - |
| 16-23-216-014-0000 16-15-412-029-0000 16-14-318-028-0000 16-12-318-028-0000 16-14-328-040-0000 16-22-217-011-0000 16-23-102-001-0000 16-22-13-017-00000 16-22-213-017-00000 16-22-200-023-0000 16-14-36-034-0000 16-14-36-034-0000 16-14-36-034-0000 16-13-308-027-0000 16-23-114-032-0000 16-23-114-032-0000 16-23-13-0000 16-23-13-00000 16-23-13-00000 16-23-13-00000 16-23-13-00000 16-23-13-00000 16-23-13-00000 16-23-13-00000 16-23-13-00000 16-23-13-00000 16-23-13-00000 16-23-13-00000 16-23-13-00000 16-23-13-000000 16-23-13-00000 16-23-13-00000 16-23-13-00000 16-23-13-00000 16-23-13-00000 16-23-13-00000 16-23-13-00000 16-23-13-00000 16-23-13-00000 16-23-13-000000 16-23-13-000000 16-23-13-000000000000000000000000000000000 | 1445 S ST LOUIS AVE 4031 W FIFTH AVE 914 SINDEPENDENCE BLVD 1532 S KEELER AVE 3714 W ROOSEVELT RD 1437 S TRUMBULL AVE 3859 W ROOSEVELT RD 1340 S KARLOV AVE 4025 W 16TH ST 1249 S KOSTNER AVE 3232 W FLOURNOY ST 3924 W ROOSEVELT RD 3842 W LEXINGTON ST 3555 W DOUGLAS BLVD 1516 S KENNETH AVE 1654 S DRAKE AVE 4312 W 14TH ST 3107 W LEXINGTON ST 1816 S PULASKI RD 1570 S WEELER AVE 3137 W DOUGLAS BLVD 1510 S KEELER AVE 3517 W DOUGLAS BLVD 1432 S PULASKI RD 1550 S TRUMBULL AVE 1337 S KOMENSKY AVE 1409 S KENNETH AVE 1534 S KILBOURN AVE 1534 S KILBOURN AVE 1534 S KEELER AVE 4008 W TAYLOR ST 1303 S LAWNDALE AVE 4353 W ROOSEVELT RD 1437 S DRAKE AVE 4401 W TAYLOR ST 1303 S LAWNDALE AVE 4353 W ROOSEVELT RD 1437 S DRAKE AVE 4401 W 16TH ST 1610 S TRUMBULL AVE 1337 S NOMENSKY AVE 4405 S TRUMBULL AVE 1335 S LAWNDALE AVE 4353 W ROOSEVELT RD 1437 S DRAKE AVE | Owned by City | RT-4 RM-5 RT-4 C1-2 RT-4 B3-2 RT-4 RT-4 RT-4 RT-4 RT-4 RT-4 RT-4 RT-4 | 24 WEST GARFIELD PARK 24 WEST GARFIELD PARK 24 NORTH LAWNDALE 25 RORTH LAWNDALE 26 NORTH LAWNDALE 26 NORTH LAWNDALE 27 NORTH LAWNDALE 28 NORTH LAWNDALE 29 NORTH LAWNDALE 24 NORTH LAWNDALE 24 NORTH LAWNDALE 25 NORTH LAWNDALE 26 NORTH LAWNDALE 26 NORTH LAWNDALE 27 NORTH LAWNDALE 28 NORTH LAWNDALE 28 NORTH LAWNDALE 29 NORTH LAWNDALE 20 NORTH LAWNDALE | Unverified - Unverified - Partially Verified - Unverified - Unverified - Unverified - Partially Verified - Unverified - Unverified - Unverified - Partially Verified - | 10/4/1984 - 8/22/1977 - 4/3/1984 - 11/9/1973 - 9/19/1980 - 10/4/1976 - 1/28/1976 - 1/23/1975 - 10/30/1980 - 11/15/1978 - 9/1/1989 - 12/23/1987 - |
| 16-23-216-014-0000 16-15-412-029-0000 16-14-318-028-0000 16-24-226-033-0000 16-14-328-040-0000 16-23-217-011-0000 16-23-102-001-0000 16-22-210-017-0000 16-22-210-017-0000 16-22-200-023-0000 16-14-306-027-0000 16-14-306-027-0000 16-23-214-032-0000 16-23-214-032-0000 16-23-214-032-0000 16-23-214-032-0000 16-23-110-032-0000 16-23-110-032-0000 16-23-110-032-0000 16-23-215-030-0000 16-23-215-030-0000 16-23-215-030-0000 16-23-215-030-0000 16-23-215-030-0000 16-23-215-030-0000 16-23-215-030-0000 16-23-215-030-0000 16-23-215-030-0000 16-23-215-030-0000 16-23-215-030-0000 16-23-215-030-0000 16-23-215-030-0000 16-23-110-030-0000 16-23-110-030-0000 16-23-110-030-0000 16-23-110-030-0000 16-23-110-030-0000 16-23-110-030-0000 16-23-110-030-0000 16-23-215-030-0000 16-23-215-030-0000 16-23-215-030-0000 16-23-215-030-0000 16-23-215-030-0000 16-23-215-030-0000 16-23-215-030-0000 16-23-215-030-0000 16-23-215-030-0000 16-23-215-030-0000 16-23-215-030-0000 16-23-215-030-0000 16-23-215-030-0000 16-23-215-030-0000 16-23-215-030-0000 16-23-215-030-0000 16-23-215-030-0000 16-23-215-030-0000 16-23-215-030-0000 16-23-215-030-0000 16-23-215-030-0000 16-23-215-030-0000 16-23-215-030-0000 16-23-215-030-0000 16-23-215-030-0000 | 1445 S ST LOUIS AVE 4031 W FIFTH AVE 914 SINDEPENDENCE BLVD 1532 S KEELER AVE 3714 W ROOSEVELT RD 1340 S KARLOV AVE 4025 W 16TH ST 1249 S KOSTNER AVE 3232 W FLOURNOY ST 3924 W ROOSEVELT RD 3842 W LEXINGTON ST 3924 W ROOSEVELT RD 3842 W LEXINGTON ST 3555 W DOUGLAS BLVD 1516 S KENNETH AVE 1654 S DRAKE AVE 4312 W 14TH ST 3107 W LEXINGTON ST 1816 S PULASKI RD 1340 S INDEPENDENCE BLVD 1510 S KEELER AVE 3517 W DOUGLAS BLVD 1332 S INDEPENDENCE BLVD 1332 S INDEPENDENCE BLVD 1332 S INDEPENDENCE BLVD 1335 S TRUMBULL AVE 1337 S KOMENSKY AVE 1409 S KENNETH AVE 1534 S KILBOURN AVE 1346 S KEELER AVE 4008 W TAYLOR ST 1303 S LAWNDALE AVE 4353 W ROOSEVELT RD 1437 S DRAKE AVE 4041 W 16TH ST 1610 S TRUMBULL AVE 1337 S DRAKE AVE 4041 W 16TH ST 1610 S TRUMBULL AVE 1330 S DRAKE AVE 4041 W 16TH ST 1610 S TRUMBULL AVE 3201 W FLOURNOY ST 1308 S PULASKI RD | Owned by City | RT-4 RM-5 RT-4 C1-2 RT-4 B3-2 RT-4 RT-4 RT-4 RT-4 RT-4 RT-4 RT-4 RT-4 | 24 WEST GARFIELD PARK 24 WEST GARFIELD PARK 24 NORTH LAWNDALE 25 NORTH LAWNDALE 26 NORTH LAWNDALE 27 NORTH LAWNDALE 28 NORTH LAWNDALE 29 NORTH LAWNDALE 24 NORTH LAWNDALE 25 NORTH LAWNDALE 26 NORTH LAWNDALE 27 NORTH LAWNDALE 28 NORTH LAWNDALE 28 NORTH LAWNDALE 29 NORTH LAWNDALE 24 NORTH LAWNDALE 25 NORTH LAWNDALE 26 NORTH LAWNDALE 27 NORTH LAWNDALE 28 NORTH LAWNDALE 29 NORTH LAWNDALE 29 NORTH LAWNDALE 20 NORTH LAWNDALE 20 NORTH LAWNDALE 21 NORTH LAWNDALE 22 NORTH LAWNDALE 24 NORTH LAWNDALE 25 NORTH LAWNDALE 26 NORTH LAWNDALE 27 NORTH LAWNDALE 28 NORTH LAWNDALE 29 NORTH LAWNDALE 20 NORTH LAWNDALE 20 NORTH LAWNDALE 21 NORTH LAWNDALE 24 NORTH LAWNDALE 25 NORTH LAWNDALE 26 NORTH LAWNDALE 27 NORTH LAWNDALE 27 NORTH LAWNDALE 28 NORTH LAWNDALE 29 NORTH LAWNDALE 20 NORTH LAWNDALE 20 NORTH LAWNDALE 21 NORTH LAWNDALE 24 NORTH LAWNDALE 25 NORTH LAWNDALE 26 NORTH LAWNDALE 27 NORTH LAWNDALE 27 NORTH LAWNDALE 28 NORTH LAWNDALE 29 NORTH LAWNDALE 20 NORTH LAWNDALE 20 NORTH LAWNDALE 21 NORTH LAWNDALE 24 NORTH LAWNDALE 25 NORTH LAWNDALE 26 NORTH LAWNDALE 27 NORTH LAWNDALE 27 NORTH LAWNDALE 27 NORTH LAWNDALE 28 NORTH LAWNDALE 29 NORTH LAWNDALE 29 NORTH LAWNDALE 20 NORTH LAWNDALE 20 NORTH LAWNDALE 20 N | Unverified - Unverified - Partially Verified - Unverified - Unverified - Unverified - Partially Verified - Unverified - Unverified - Unverified - Unverified - Unverified - Partially Verified - | 10/4/1984 - 8/22/1977 - 4/3/1984 - 11/9/1973 - 9/19/1980 - 10/4/1976 - 1/28/1976 - 1/23/1975 - 10/30/1980 - 11/15/1978 - 9/11/1989 - 12/23/1987 - 10/30/1980 - |
| 16-23-216-014-0000 16-15-412-029-0000 16-14-318-028-0000 16-12-318-028-0000 16-14-328-040-0000 16-22-217-011-0000 16-23-102-001-0000 16-22-13-017-00000 16-22-213-017-00000 16-22-200-023-0000 16-14-36-034-0000 16-14-36-034-0000 16-14-36-034-0000 16-13-308-027-0000 16-23-114-032-0000 16-23-114-032-0000 16-23-13-0000 16-23-13-00000 16-23-13-00000 16-23-13-00000 16-23-13-00000 16-23-13-00000 16-23-13-00000 16-23-13-00000 16-23-13-00000 16-23-13-00000 16-23-13-00000 16-23-13-00000 16-23-13-00000 16-23-13-000000 16-23-13-00000 16-23-13-00000 16-23-13-00000 16-23-13-00000 16-23-13-00000 16-23-13-00000 16-23-13-00000 16-23-13-00000 16-23-13-00000 16-23-13-00000 16-23-13-00000 16-23-13-00000 16-23-13-00000 16-23-13-00000 16-23-13-00000 16-23-13-00000 16-23-13-000000 16-23-13-0000000 16-23-13-000000000000000000000000000000000 | 1445 S ST LOUIS AVE 4031 W FIFTH AVE 914 SINDEPENDENCE BLVD 1532 S KEELER AVE 3714 W ROOSEVELT RD 1437 S TRUMBULL AVE 3859 W ROOSEVELT RD 1340 S KARLOV AVE 4025 W 16TH ST 1249 S KOSTNER AVE 3232 W FLOURNOY ST 3924 W ROOSEVELT RD 3842 W LEXINGTON ST 3555 W DOUGLAS BLVD 1516 S KENNETH AVE 1654 S DRAKE AVE 4312 W 14TH ST 3107 W LEXINGTON ST 1816 S PULASKI RD 1570 S WEELER AVE 3137 W DOUGLAS BLVD 1510 S KEELER AVE 3517 W DOUGLAS BLVD 1432 S PULASKI RD 1550 S TRUMBULL AVE 1337 S KOMENSKY AVE 1409 S KENNETH AVE 1534 S KILBOURN AVE 1534 S KILBOURN AVE 1534 S KEELER AVE 4008 W TAYLOR ST 1303 S LAWNDALE AVE 4353 W ROOSEVELT RD 1437 S DRAKE AVE 4401 W TAYLOR ST 1303 S LAWNDALE AVE 4353 W ROOSEVELT RD 1437 S DRAKE AVE 4401 W 16TH ST 1610 S TRUMBULL AVE 1337 S NOMENSKY AVE 4405 S TRUMBULL AVE 1335 S LAWNDALE AVE 4353 W ROOSEVELT RD 1437 S DRAKE AVE | Owned by City | RT-4 RM-5 RT-4 C1-2 RT-4 B3-2 RT-4 RT-4 RT-4 RT-4 RT-4 RT-4 RT-4 RT-4 | 24 WEST GARFIELD PARK 24 WEST GARFIELD PARK 24 NORTH LAWNDALE 25 RORTH LAWNDALE 26 NORTH LAWNDALE 26 NORTH LAWNDALE 27 NORTH LAWNDALE 28 NORTH LAWNDALE 29 NORTH LAWNDALE 24 NORTH LAWNDALE 24 NORTH LAWNDALE 25 NORTH LAWNDALE 26 NORTH LAWNDALE 26 NORTH LAWNDALE 26 NORTH LAWNDALE 27 NORTH LAWNDALE 28 NORTH LAWNDALE | Unverified - Unverified - Partially Verified - Unverified - Unverified - Unverified - Partially Verified - Unverified - Unverified - Unverified - Partially Verified - | 10/4/1984 - 8/22/1977 - 4/3/1984 - 11/9/1973 - 9/19/1980 - 10/4/1976 - 1/28/1976 - 1/23/1975 - 10/30/1980 - 11/15/1978 - 9/1/1989 - 12/23/1987 - |

| 16-22-229-043-0000 16-22-224-033-0000 | | | | | | |
|--------------------------------------------------------------------------------------------------------------------------------------------------------------------------------------------------------------------------------------------------------------------------------------------------------------------------------------------------------------------------------------------------------------------------------------------------------------------------------------------------------------------------------------------------------------------------------------------------------------------------------------------------------------------------------------------------------------------------------------------------------------------------------------------------------------------------------------------------------------------------------------------------------------------------------------------------------------------------------------------------------------------------------------------------------------------------------------------------------------------------------|--------------------------------------------------------------------------------------------------------------------------------------------------------------------------------------------------------------------------------------------------------------------------------------------------------------------------------------------------------------------------------------------------------------------------------------------------------------------------------------------------------------------------------------------------------------------------------------------------------------------------------------------------------------------------------------------------------------------------------------------------------------------------------------------------------------------------------------------------------------------------------------------------------------------------------------------------------------------------------------------------------------------------------------------------------------------------------------------------------------------------------------------------------------------------------------------------------------------------------------------------------------------------------------------------------------------------------------------------------------------------------------------------------------------------------------------------------------------------------------------------------------------------------------------------------------------------------------------------------------------------------------------------------------------------------------------------------------------------------------------------------------------------------------------------------------------------------------------------------------------------------------------------------------------------------------------------------------------------------------------------------------------------------------------------------------------------------------------------------------------------------|-----------------------------------------------------------------------------------------------------------------------------------------------------------------------------------------------------------------------------------------------------------------------------------------------------------------------------------------------------------------------------------------------------------------------------------------------------------------------------------------------------------------------------------------------------------------------------------------------------------------------------------------------------------------------------------------------------------------------------------------------------------------------------------------------------------------------------------------------------------------------------------------------------------------------------------------------------------------------------------------------------------------------------------|----------------------------------------------------------------------------------------------------------------------------------------------------------------------------------------------|--------------------------------------------------------------------------------------------------------------------------------------------------------------------------------------------------------------------------------------------------------------------------------------------------------------------------------------------------------------------------------------------------------------------------------------------------------------------------------------------------------------------------------------------------------------------------------------------------------------------------------------------------------------------------------------------------------------------------------------------------------------------------------------------------------------------------------------------------------------------------------------------------------------------------------------------------------------------------------------------------------------------------------------------------------------------------------------------------------------------------------------------------------------------------------------------------------------------------------------------------------------------------------------------------------------------------------------------------------------------------------------------------------------------------------------------------------------------------------------------------------------------------------------------------------------------------------------------------------------------------------------------------------------------------------------------------------------------------------------------------------------------------------------------------------------------------------------------------------------------------------------------------------------------------------------------------------------------------------------------------------------------------------------------------------------------------------------------------------------------------------|-------------------------------------------------------------------------------------------------------------------------------------------------------------------------------------------------------------------------------------------------------------------------------------------------------------------------------------------------------------------------------------------------------------------------------------------------------------------------------------------------------------------------------------------------------------------------------------------------------------------------------------------------------------------------------------------------------------------------------------------------------------------------------------------------------------------------------------------------------------------------------------------------------------------------------------------------------------------------------------------------------------------------------------------------------------------------------------------------------------------------------------------------------------------------------------------------------------------------------------------------------------------------------------------------------------------------------------------------------------------------------------------------------------------------------------------------------------------------------------------------------------------------------------------------------------------------------------------------------------------------------------------------------------------------------------------------------------------------------------------------------------------------------------------------------------------------------------------------------------------------------------------------------------------------------------------------------------------------------------------------------------------------------|----------------------------------------------------------------------------------------------------------------------------------------------------------------|
| | 4048 W 16TH ST | Owned by City - | B3-2 | 24 NORTH LAWNDALE | Unverified - | 8/22/1977 - |
| 16-14-302-033-0000 | 1546 S KILDARE AVE 3818 W FLOURNOY ST | Owned by City - Owned by City - | RT-4 RT-4 | 24 NORTH LAWNDALE 24 WEST GARFIELD PARK | Partially Verified Partially Verified | 3/9/1982 - |
| 16-22-223-025-0000 | 1522 S KOLIN AVE | Owned by City - | RT-4 | 24 NORTH LAWNDALE | Partially Verified | 9/25/1969 - |
| 16-13-312-043-0000 | 3102 W ARTHINGTON ST | Owned by City - | RT-4 | 24 EAST GARFIELD PARK | Partially Verified | 3/24/1982 - |
| 16-23-114-002-0000 | 3945 W 14TH ST | Owned by City - | RT-4 | 24 NORTH LAWNDALE | Unverified - | |
| 16-23-128-016-0000 | 1545 S LAWNDALE AVE | Owned by City - | RT-4 | 24 NORTH LAWNDALE | Unverified - | - |
| 16-14-317-041-0000 | 3905 W ARTHINGTON ST | Owned by City - | RT-4 | 24 WEST GARFIELD PARK | Partially Verified | 5/27/1981 - |
| 16-23-217-022-0000 | 1438 S HOMAN AVE | Owned by City - | RT-4 | 24 NORTH LAWNDALE | Partially Verified - | - |
| 16-14-401-043-0000 | 611 S ST LOUIS AVE | Owned by City - | M1-3 | 24 EAST GARFIELD PARK | Partially Verified | 12/14/1998 - |
| 16-23-120-027-0000 | 1446 S MILLARD AVE | Owned by City - | RT-4 | 24 NORTH LAWNDALE | Partially Verified | 1/29/1975 - |
| 16-22-202-046-0000 | 4255 W ROOSEVELT RD | Owned by City - | C1-2 | 24 NORTH LAWNDALE | Partially Verified | 8/22/1977 - |
| 16-23-214-025-0000 | 1438 S DRAKE AVE | Owned by City - | RT-4 | 24 NORTH LAWNDALE | Partially Verified - | - |
| 16-23-223-002-0000 | 1503 S DRAKE AVE | Owned by City - | RT-4 | 24 NORTH LAWNDALE | Partially Verified - | |
| 16-22-219-034-0000 | 1444 S KEDVALE AVE | Owned by City - | RT-4 | 24 NORTH LAWNDALE | Partially Verified | 10/22/1974 - |
| 16-15-312-026-0000 | 4738 W FIFTH AVE | Owned by City - | M1-2 RT-4 | 24 AUSTIN | Unverified - | 1/6/1989 - |
| 16-23-118-012-0000 16-23-303-031-0000 | 1459 S HAMLIN AVE 1618 S HAMLIN AVE | Owned by City - Owned by City - | RT-4 | 24 NORTH LAWNDALE 24 NORTH LAWNDALE | Partially Verified Unverified - | 1/0/1989 - |
| 16-23-305-031-0000 | 1649 S RIDGEWAY AVE | Owned by City - | RT-4 | 24 NORTH LAWNDALE | Unverified - | - |
| 16-15-412-009-0000 | 4037 W FIFTH AVE | Owned by City - | RT-4 | 24 WEST GARFIELD PARK | Unverified - | _ |
| 16-23-128-032-0000 | 3658 W 16TH ST | Owned by City - | B3-2 | 24 NORTH LAWNDALE | Partially Verified - | _ |
| 16-14-422-021-0000 | 3518 W GRENSHAW ST | Owned by City - | RT-4 | 24 NORTH LAWNDALE | Partially Verified | 9/10/1976 - |
| 16-22-405-025-0000 | 1653 S KEDVALE AVE | Owned by City - | RS-3 | 24 NORTH LAWNDALE | Unverified - | - |
| 16-22-202-041-0000 | 1250 S TRIPP AVE | Owned by City - | RT-4 | 24 NORTH LAWNDALE | Unverified - | - |
| 16-22-413-026-0000 | 1808 S PULASKI RD | Owned by City - | C1-2 | 24 NORTH LAWNDALE | Unverified - | - |
| 16-22-209-036-0000 | 4306 W 14TH ST | Owned by City - | RT-4 | 24 NORTH LAWNDALE | Partially Verified | 1/6/1983 - |
| 16-22-211-046-0000 | 1357 S TRIPP AVE | Owned by City - | RT-4 | 24 NORTH LAWNDALE | Partially Verified | 1/12/1976 - |
| 16-23-216-015-0000 | 1447 S ST LOUIS AVE | Owned by City - | RT-4 | 24 NORTH LAWNDALE | Partially Verified - | - |
| 16-15-312-033-0000 | 4712 W FIFTH AVE | Owned by City - | M1-2 | 24 AUSTIN | Unverified - | = |
| 16-13-316-014-0000 | 3137 W ARTHINGTON ST | Owned by City - | RT-4 | 24 EAST GARFIELD PARK | Partially Verified | 5/21/1975 - |
| 16-22-406-029-0000 | 1628 S KOMENSKY AVE | Owned by City - | RS-3 | 24 NORTH LAWNDALE | Partially Verified | 10/30/1980 - |
| 16-15-410-002-0000 | 4157 W FIFTH AVE | Owned by City - | RT-4 | 24 WEST GARFIELD PARK | Partially Verified | 6/11/1980 - |
| 16-22-110-034-0000 | 1430 S KOSTNER AVE | Owned by City - | RT-4 | 24 NORTH LAWNDALE | Partially Verified | 10/7/1988 - |
| 16-23-110-030-0000 | 1334 S INDEPENDENCE BLVD | Owned by City - | RT-4 | 24 NORTH LAWNDALE | Partially Verified | 9/7/1989 - |
| 16-14-400-012-0000 | 3536 W FLOURNOY ST | Owned by City - | RT-4 | 24 EAST GARFIELD PARK | Unverified - | - |
| 16-23-403-019-0000 16-22-215-014-0000 | 1653 S TRUMBULL AVE 1345 S KOMENSKY AVE | Owned by City - | RT-4 RT-4 | 24 NORTH LAWNDALE 24 NORTH LAWNDALE | Partially Verified - | 12/16/1974 - |
| 16-23-214-024-0000 | 1434 S DRAKE AVE | Owned by City - Owned by City - | RT-4 | 24 NORTH LAWNDALE | Partially Verified Partially Verified - | 12/10/15/4 |
| 16-14-408-002-0000 | 3553 W LEXINGTON ST | Owned by City - | RT-4 | 24 EAST GARFIELD PARK | Partially Verified | 12/28/1979 - |
| 16-23-105-012-0000 | 1227 S LAWNDALE AVE | Owned by City - | RT-4 | 24 NORTH LAWNDALE | Partially Verified | 2/28/1978 - |
| 16-15-327-019-0000 | 4448 W GRENSHAW ST | Owned by City - | M2-2 | 24 NORTH LAWNDALE | Partially Verified | 5/9/1978 - |
| 16-23-215-004-0000 | 3513 W DOUGLAS BLVD | Owned by City - | RT-4 | 24 NORTH LAWNDALE | Unverified - | 3,3,13.0 |
| 16-23-303-033-0000 | 1626 S HAMLIN AVE | Owned by City - | RT-4 | 24 NORTH LAWNDALE | Unverified - | - |
| 16-13-312-017-0000 | 3125 W POLK ST | Owned by City - | RT-4 | 24 EAST GARFIELD PARK | Unverified - | _ |
| 16-15-413-030-0000 | 4036 W POLK ST | Owned by City - | RS-3 | 24 WEST GARFIELD PARK | Partially Verified | 5/16/1973 - |
| 16-23-100-007-0000 | 3940 W ROOSEVELT RD | Owned by City - | C1-2 | 24 NORTH LAWNDALE | Partially Verified | 1/26/1981 - |
| 16-22-202-047-0000 | 2141 S KILDARE AVE | Owned by City - | RS-3 | 24 NORTH LAWNDALE | Partially Verified | 9/20/1973 - |
| 16-23-126-022-0000 | 1522 S RIDGEWAY AVE | Owned by City - | RT-4 | 24 NORTH LAWNDALE | Partially Verified | 4/13/1976 - |
| 16-15-316-007-0000 | 749 S KOLMAR AVE | Owned by City - | RS-3 | 24 WEST GARFIELD PARK | Unverified - | - |
| 16-23-214-031-0000 | 3551 W DOUGLAS BLVD | Owned by City - | RT-4 | 24 NORTH LAWNDALE | Unverified - | = |
| 16-15-417-022-0000 | 4105 W ARTHINGTON ST | Owned by City - | RS-3 | 24 WEST GARFIELD PARK | Partially Verified | 10/22/1979 - |
| 16-13-325-027-0000 | 1122 S ALBANY AVE | Owned by City - | RT-4 | 24 NORTH LAWNDALE | Partially Verified | 12/27/1978 - |
| 16-13-320-006-0000 | 3126 W FILLMORE ST | Owned by City - | M1-2 | 24 NORTH LAWNDALE | Partially Verified | 6/11/1980 - |
| 16-23-105-010-0000 16-23-114-006-0000 | 1219 S LAWNDALE AVE 3935 W 14TH ST | Owned by City - | RT-4 RT-4 | 24 NORTH LAWNDALE 24 NORTH LAWNDALE | Partially Verified | 12/19/1975 - |
| 16-23-114-006-0000 | 1544 S KILDARE AVE | Owned by City - Owned by City - | RT-4 | 24 NORTH LAWNDALE | Partially Verified Partially Verified | 11/9/1973 - 12/28/1979 - |
| 16-23-110-037-0000 | 1338 S INDEPENDENCE BLVD | Owned by City - | RT-4 | 24 NORTH LAWNDALE | Partially Verified | 9/7/1989 - |
| 16-23-122-031-0000 | 1536 S HARDING AVE | Owned by City - | RT-4 | 24 NORTH LAWNDALE | Partially Verified | 9/29/1987 - |
| 16-23-224-037-0000 | 1542 S TRUMBULL AVE | Owned by City - | RT-4 | 24 NORTH LAWNDALE | Partially Verified - | 3/23/1307 |
| | | | M1-2 | 24 NORTH LAWNDALE | Partially Verified | 8/31/1986 - |
| | 3122 W FILLMORE ST | Owned by City - | | | | |
| 16-13-320-007-0000 | 3122 W FILLMORE ST 1245 S MILLARD AVE | | RT-4 | 24 NORTH LAWNDALE | Unverified - | _ |
| | 3122 W FILLMORE ST 1245 S MILLARD AVE 4042 W POLK ST | Owned by City - | RT-4 RS-3 | 24 NORTH LAWNDALE 24 WEST GARFIELD PARK | | 10/16/1970 - |
| 16-13-320-007-0000 16-23-106-020-0000 | 1245 S MILLARD AVE | | | | Unverified - Partially Verified - Partially Verified - | 10/16/1970 - - |
| 16-13-320-007-0000 16-23-106-020-0000 16-15-413-028-0000 | 1245 S MILLARD AVE 4042 W POLK ST | Owned by City - Owned by City - | RS-3 | 24 WEST GARFIELD PARK | Partially Verified | 10/16/1970 - - - |
| 16-13-320-007-0000 16-23-106-020-0000 16-15-413-028-0000 16-23-306-008-0000 | 1245 S MILLARD AVE 4042 W POLK ST 1623 S LAWNDALE AVE | Owned by City - Owned by City - Owned by City - | RS-3 RT-4 | 24 WEST GARFIELD PARK 24 NORTH LAWNDALE | Partially Verified Partially Verified - | 10/16/1970 - - - - |
| 16-13-320-007-0000 16-23-106-020-0000 16-15-413-028-0000 16-23-306-008-0000 16-23-217-005-0000 | 1245 S MILLARD AVE 4042 W POLK ST 1623 S LAWNDALE AVE 1421 S TRUMBULL AVE | Owned by City - Owned by City - Owned by City - Owned by City - | RS-3 RT-4 RT-4 | 24 WEST GARFIELD PARK 24 NORTH LAWNDALE 24 NORTH LAWNDALE | Partially Verified Partially Verified - Unverified - | 10/16/1970 - - - - 2/8/1982 - |
| 16-13-320-007-0000 16-23-106-020-0000 16-15-413-028-0000 16-23-306-008-0000 16-23-217-005-0000 16-23-306-015-0000 | 1245 S MILLARD AVE 4042 W POLK ST 1623 S LAWNDALE AVE 1421 S TRUMBULL AVE 1649 S LAWNDALE AVE 133 S CENTRAL PARK AVE 1601 S RIDGEWAY AVE | Owned by City - | RS-3 RT-4 RT-4 RT-4 | 24 WEST GARFIELD PARK 24 NORTH LAWNDALE 24 NORTH LAWNDALE 24 NORTH LAWNDALE | Partially Verified Partially Verified Unverified Partially Verified | - - - |
| 16-13-320-007-0000 16-23-106-020-0000 16-13-413-028-0000 16-23-306-008-0000 16-23-306-015-0000 16-14-404-005-0000 16-13-305-041-00000 16-23-305-041-00000 16-23-301-003-00000 | 1245 S MILLARD AVE 4042 W POLK ST 1623 S LAWNDALE AVE 1421 S TRUMBULL AVE 1649 S LAWNDALE AVE 713 S CENTRAL PARK AVE 1601 S RIOSEWAY AVE 3155 W OGDEN AVE | Owned by City | RS-3 RT-4 RT-4 RT-4 RT-4 B3-2 B3-2 | 24 WEST GARFIELD PARK 24 NORTH LAWNDALE 24 NORTH LAWNDALE 24 NORTH LAWNDALE 24 EAST GARFIELD PARK 24 NORTH LAWNDALE 24 NORTH LAWNDALE 24 NORTH LAWNDALE | Partially Verified Partially Verified Unverified Partially Verified Partially Verified Unverified Partially Verified Partially Verified | - - - |
| 16-13-320-007-0000 16-23-106-020-0000 16-13-413-028-0000 16-23-306-008-0000 16-23-306-015-0000 16-23-306-015-0000 16-14-404-005-0000 16-23-305-041-0000 16-23-305-041-0000 16-23-400-063-0000 | 1245 S MILLARD AVE 4042 W POLK ST 1623 S LAWNDALE AVE 1421 S TRUMBULL AVE 1649 S LAWNDALE AVE 713 S CENTRAL PARK AVE 1601 S RIDGEWAY AVE 3155 W OGDEN AVE 1648 S DRAKE AVE | Owned by City - | RS-3 RT-4 RT-4 RT-4 RT-4 B3-2 B3-2 RT-4 | 24 WEST GARFIELD PARK 24 NORTH LAWNDALE 24 NORTH LAWNDALE 24 NORTH LAWNDALE 24 EAST GARFIELD PARK 24 NORTH LAWNDALE 24 NORTH LAWNDALE 24 NORTH LAWNDALE 24 NORTH LAWNDALE | Partially Verified Partially Verified Unverified Partially Verified Partially Verified Unverified Partially Verified Partially Verified Partially Verified | - - - |
| 16-13-320-007-0000 16-23-106-020-0000 16-15-413-028-0000 16-23-306-008-0000 16-23-306-015-0000 16-23-306-015-0000 16-23-305-041-0000 16-23-305-041-0000 16-23-400-063-0000 16-15-416-022-0000 | 1245 S MILLARD AVE 4042 W POLK ST 1623 S LAWNDALE AVE 1421 S TRUMBULL AVE 1649 S LAWNDALE AVE 133 S CENTRAL PARK AVE 1601 S RIDGEWAY AVE 3155 W OGDEN AVE 1648 S DRAKE AVE 4228 W TAYLOR ST | Owned by City - | RS-3 RT-4 RT-4 RT-4 RT-4 B3-2 B3-2 RT-4 M1-2 | 24 WEST GARFIELD PARK 24 NORTH LAWNDALE 24 NORTH LAWNDALE 24 NORTH LAWNDALE 24 EAST GARFIELD PARK 24 NORTH LAWNDALE 24 NORTH LAWNDALE 24 NORTH LAWNDALE 24 NORTH LAWNDALE 24 WEST GARFIELD PARK | Partially Verified Partially Verified Unverified Partially Verified Partially Verified Unverified Partially Verified Partially Verified Unverified Unverified Unverified | - - - |
| 16-13-320-007-0000 16-23-106-020-0000 16-13-413-028-0000 16-23-306-008-0000 16-23-306-015-0000 16-14-04-005-0000 16-13-305-041-0000 16-23-305-041-0000 16-23-400-063-0000 16-15-416-022-0000 16-23-305-032-0000 | 1245 S MILLARD AVE 4042 W POLK ST 1623 S LAWNDALE AVE 1421 S TRUMBULL AVE 1649 S LAWNDALE AVE 713 S CENTRAL PARK AVE 1601 S RIDGEWAY AVE 3155 W OGDEN AVE 1648 S DRAKE AVE 4228 W TAYLOR ST 1634 S LAWNDALE AVE | Owned by City - | RS-3 RT-4 RT-4 RT-4 RT-4 B3-2 B3-2 RT-4 M1-2 RT-4 | 24 WEST GARFIELD PARK 24 NORTH LAWNDALE 24 NORTH LAWNDALE 24 NORTH LAWNDALE 24 EAST GARFIELD PARK 24 NORTH LAWNDALE 24 NORTH LAWNDALE 24 NORTH LAWNDALE 24 WEST GARFIELD PARK 24 WEST GARFIELD PARK 24 NORTH LAWNDALE | Partially Verified Partially Verified Unverified - Partially Verified Unverified - Partially Verified Partially Verified - Partially Verified - Unverified - Unverified - Unverified - Unverified - | 2/8/1982 - - - - - - |
| 16-13-320-007-0000 16-23-106-020-0000 16-13-413-028-0000 16-23-306-008-0000 16-23-306-015-0000 16-14-404-005-0000 16-23-305-041-0000 16-23-305-041-0000 16-23-400-063-0000 16-15-416-022-0000 16-13-427-036-0000 16-13-427-036-0000 | 1245 S MILLARD AVE 4042 W POLK ST 1623 S LAWNDALE AVE 1421 S TRUMBULL AVE 1649 S LAWNDALE AVE 713 S CENTRAL PARK AVE 1601 S RIDGEWAY AVE 3155 W OGDEN AVE 1648 S DRAKE AVE 4228 W TAYLOR ST 1634 S LAWNDALE AVE 4114 W ROOSEVELT RD | Owned by City - | RS-3 RT-4 RT-4 RT-4 RT-4 B3-2 B3-2 RT-4 M1-2 RT-4 C1-2 | 24 WEST GARFIELD PARK 24 NORTH LAWNDALE 24 NORTH LAWNDALE 24 NORTH LAWNDALE 24 EAST GARFIELD PARK 24 NORTH LAWNDALE 24 NORTH LAWNDALE 24 NORTH LAWNDALE 24 WEST GARFIELD PARK 24 NORTH LAWNDALE 24 NORTH LAWNDALE 24 NORTH LAWNDALE 24 NORTH LAWNDALE | Partially Verified Partially Verified Unverified Partially Verified Partially Verified Unverified Partially Verified Partially Verified Unverified Unverified Unverified Partially Verified Partially Verified Partially Verified | 2/8/1982 - - - - - - - - - - - - - - - - - - - |
| 16-13-320-007-0000 16-23-106-020-0000 16-13-413-028-0000 16-23-306-008-0000 16-23-306-015-0000 16-23-306-015-0000 16-23-305-041-0000 16-24-301-003-0000 16-24-301-003-0000 16-23-305-032-0000 16-15-416-022-0000 16-15-427-036-0000 16-12-427-036-0000 | 1245 S MILLARD AVE 4042 W POLK ST 1623 S LAWNDALE AVE 1421 S TRUMBULL AVE 1649 S LAWNDALE AVE 135 S CENTRAL PARK AVE 1601 S RIDGEWAY AVE 3155 W OGDEN AVE 1648 S DRAKE AVE 4228 W TAYLOR ST 1634 S LAWNDALE AVE 4114 W ROOSEVELT RD 1353 S KOMENSKY AVE | Owned by City - | RS-3 RT-4 RT-4 RT-4 RT-4 B3-2 B3-2 RT-4 M1-2 RT-4 C1-2 RT-4 | 24 WEST GARFIELD PARK 24 NORTH LAWNDALE 24 NORTH LAWNDALE 24 NORTH LAWNDALE 24 EAST GARFIELD PARK 24 NORTH LAWNDALE 24 NORTH LAWNDALE 24 NORTH LAWNDALE 24 WEST GARFIELD PARK 24 NORTH LAWNDALE 24 WEST GARFIELD PARK 24 NORTH LAWNDALE 24 NORTH LAWNDALE 24 NORTH LAWNDALE | Partially Verified Partially Verified Unverified Partially Verified Partially Verified Unverified Partially Verified Partially Verified Unverified Unverified Unverified Unverified Partially Verified Partially Verified Partially Verified Partially Verified | 2/8/1982 - - - - - - |
| 16-13-320-007-0000 16-23-106-020-0000 16-13-413-028-0000 16-23-306-008-0000 16-23-306-015-0000 16-13-306-015-0000 16-14-404-005-0000 16-23-305-041-0000 16-23-305-041-0000 16-23-400-063-0000 16-15-416-022-0000 16-15-427-036-0000 16-15-427-036-0000 16-22-215-018-00000 16-22-215-018-00000 | 1245 S MILLARD AVE 4042 W POLK ST 1623 S LAWNDALE AVE 1421 S TRUMBULL AVE 1649 S LAWNDALE AVE 1313 S CENTRAL PARK AVE 1601 S RIDGEWAY AVE 3155 W OGDEN AVE 1648 S DRAKE AVE 4228 W TAYLOR ST 1634 S LAWNDALE AVE 4114 W ROOSEVELT RD 1333 S KOMENSKY AVE 1603 S CENTRAL PARK AVE | Owned by City - | RS-3 RT-4 RT-4 RT-4 B3-2 B3-2 RT-4 M1-2 RT-4 C1-2 RT-4 B3-2 | 24 WEST GARFIELD PARK 24 NORTH LAWNDALE 24 NORTH LAWNDALE 24 NORTH LAWNDALE 24 EAST GARFIELD PARK 24 NORTH LAWNDALE 24 NORTH LAWNDALE 24 NORTH LAWNDALE 24 WEST GARFIELD PARK 24 NORTH LAWNDALE | Partially Verified Partially Verified Unverified - Partially Verified Unverified - Partially Verified - Partially Verified - Unverified - Unverified - Unverified - Partially Verified Partially Verified Partially Verified Unverified | 2/8/1982 - - - - - - - - - - - - - - - - - - - |
| 16-13-320-007-0000 16-23-106-020-0000 16-23-306-008-0000 16-23-306-008-0000 16-23-306-015-0000 16-23-306-015-0000 16-23-305-041-0000 16-23-305-041-0000 16-23-305-031-0000 16-23-305-032-0000 16-15-416-022-0000 16-23-305-032-0000 16-15-427-036-0000 16-23-400-001-0000 16-23-400-001-0000 | 1245 S MILLARD AVE 4042 W POLK ST 1623 S LAWNDALE AVE 1421 S TRUMBULL AVE 1649 S LAWNDALE AVE 713 S CENTRAL PARK AVE 1601 S RIOGEWAY AVE 3155 W OGDEN AVE 1648 S DRAKE AVE 4228 W TAYLOR ST 1634 S LAWNDALE AVE 4114 W ROOSEVELT RD 1353 S KOMENSKY AVE 1603 S CENTRAL PARK AVE 4035 W FIFTH AVE | Owned by City - | RS-3 RT-4 RT-4 RT-4 B3-2 B3-2 RT-4 M1-2 RT-4 C1-2 RT-4 B3-2 RT-4 | 24 WEST GARFIELD PARK 24 NORTH LAWNDALE 24 NORTH LAWNDALE 24 NORTH LAWNDALE 24 RORTH LAWNDALE 24 NORTH LAWNDALE 24 NORTH LAWNDALE 24 NORTH LAWNDALE 24 WEST GARFIELD PARK 24 NORTH LAWNDALE 24 WEST GARFIELD PARK | Partially Verified Partially Verified Unverified Partially Verified Partially Verified Unverified Partially Verified Partially Verified Unverified Unverified Partially Verified Partially Verified Unverified Unverified Unverified Unverified Unverified Unverified Unverified | 2/8/1982 - - - - - - 2/18/1986 - 6/8/1987 - |
| 16-13-320-007-0000 16-23-106-020-0000 16-13-413-028-0000 16-23-306-008-0000 16-23-306-015-0000 16-13-306-015-0000 16-14-404-005-0000 16-23-305-041-0000 16-23-305-041-0000 16-23-400-063-0000 16-15-416-022-0000 16-15-427-036-0000 16-15-427-036-0000 16-22-215-018-00000 16-22-215-018-00000 | 1245 S MILLARD AVE 4042 W POLK ST 1623 S LAWNDALE AVE 1421 S TRUMBULL AVE 1649 S LAWNDALE AVE 1313 S CENTRAL PARK AVE 1601 S RIDGEWAY AVE 3155 W OGDEN AVE 1648 S DRAKE AVE 4228 W TAYLOR ST 1634 S LAWNDALE AVE 4114 W ROOSEVELT RD 1333 S KOMENSKY AVE 1603 S CENTRAL PARK AVE | Owned by City - | RS-3 RT-4 RT-4 RT-4 B3-2 B3-2 RT-4 M1-2 RT-4 C1-2 RT-4 B3-2 RT-4 RT-4 | 24 WEST GARFIELD PARK 24 NORTH LAWNDALE 24 NORTH LAWNDALE 24 NORTH LAWNDALE 24 EAST GARFIELD PARK 24 NORTH LAWNDALE 24 NORTH LAWNDALE 24 NORTH LAWNDALE 24 NORTH LAWNDALE 24 WEST GARFIELD PARK 24 NORTH LAWNDALE 24 NORTH LAWNDALE 24 NORTH LAWNDALE 24 NORTH LAWNDALE 24 WEST GARFIELD PARK 24 NORTH LAWNDALE 24 NORTH LAWNDALE 24 WEST GARFIELD PARK 24 WEST GARFIELD PARK 26 NORTH LAWNDALE 27 WEST GARFIELD PARK 27 NORTH LAWNDALE | Partially Verified Partially Verified Unverified - Partially Verified Partially Verified Unverified - Partially Verified - Partially Verified - Unverified - Unverified - Unverified - Partially Verified Partially Verified Unverified - Partially Verified Unverified - Unverified - Unverified - Partially Verified Unverified - Partially Verified Partially Verified | 2/8/1982 - - - - - - 2/18/1986 - 6/8/1987 - - - - - - - - - - - - - - - - - - - |
| 16-13-320-007-0000 16-23-106-020-0000 16-13-413-028-0000 16-23-306-008-0000 16-23-306-015-0000 16-13-410-0000 16-13-404-005-0000 16-13-305-041-0000 16-23-305-031-0000 16-15-416-022-0000 16-15-427-036-0000 16-15-427-036-0000 16-15-427-036-0000 16-15-416-022-00000 16-15-416-022-00000 16-15-416-036-00000 16-15-416-036-00000 16-15-416-036-000000000000000000000000000000000 | 1245 S MILLARD AVE 4042 W POLK ST 1623 S LAWNDALE AVE 1421 S TRUMBULL AVE 1649 S LAWNDALE AVE 135 S CENTRAL PARK AVE 1601 S RIDGEWAY AVE 3155 W OGDEN AVE 1488 S DRAKE AVE 4228 W TAYLOR ST 1634 S LAWNDALE AVE 4114 W ROOSEVELT RD 1353 S KOMENSKY AVE 1603 S CENTRAL PARK AVE 4035 W FIFTH AVE | Owned by City | RS-3 RT-4 RT-4 RT-4 B3-2 B3-2 RT-4 M1-2 RT-4 C1-2 RT-4 B3-2 RT-4 | 24 WEST GARFIELD PARK 24 NORTH LAWNDALE 24 NORTH LAWNDALE 24 NORTH LAWNDALE 24 RORTH LAWNDALE 24 NORTH LAWNDALE 24 NORTH LAWNDALE 24 NORTH LAWNDALE 24 WEST GARFIELD PARK 24 NORTH LAWNDALE 24 WEST GARFIELD PARK | Partially Verified Partially Verified Unverified - Partially Verified Unverified - Partially Verified - Partially Verified - Unverified - Unverified - Partially Verified Unverified - Partially Verified Unverified - Partially Verified Unverified - Partially Verified Partially Verified Partially Verified Partially Verified | 2/8/1982 - - - - - - 2/18/1986 - 6/8/1987 - |
| 16-13-320-007-0000 16-23-106-020-0000 16-13-413-028-0000 16-23-306-008-0000 16-23-306-015-0000 16-23-306-015-0000 16-23-305-041-0000 16-24-301-003-0000 16-23-305-032-0000 16-15-416-022-0000 16-23-305-032-0000 16-15-416-022-0000 16-23-400-001-0000 16-22-215-018-0000 16-22-215-018-0000 16-22-215-018-0000 16-22-215-018-0000 16-22-215-018-0000 16-22-215-018-0000 | 1245 S MILLARD AVE 4042 W POLK ST 1623 S LAWNDALE AVE 1421 S TRUMBULL AVE 1649 S LAWNDALE AVE 1313 S CENTRAL PARK AVE 1601 S RIDGEWAY AVE 3155 W OGDEN AVE 1648 S DRAKE AVE 4228 W TAYLOR ST 1634 S LAWNDALE AVE 4114 W ROOSEVELT RD 1353 S KOMENSKY AVE 1603 S CENTRAL PARK AVE 4035 W FIFTH AVE 4216 S KEELER AVE 4214 W FIFTH AVE | Owned by City | RS-3 RT-4 RT-4 RT-4 RT-4 B3-2 B3-2 RT-4 M1-2 RT-4 C1-2 RT-4 B3-2 RT-4 RT-4 RT-4 | 24 WEST GARFIELD PARK 24 NORTH LAWNDALE 24 NORTH LAWNDALE 24 RORTH LAWNDALE 24 RORTH LAWNDALE 24 NORTH LAWNDALE 24 NORTH LAWNDALE 24 NORTH LAWNDALE 24 WEST GARFIELD PARK 24 NORTH LAWNDALE 24 WEST GARFIELD PARK 24 NORTH LAWNDALE 24 WEST GARFIELD PARK 24 WEST GARFIELD PARK 24 AUSTIN | Partially Verified Unverified Unverified Partially Verified Partially Verified Unverified Unverified Unverified Unverified Unverified Unverified Unverified Partially Verified Partially Verified Unverified Unverified Unverified | 2/8/1982 - - - - - - 2/18/1986 - 6/8/1987 - - - - - - - - - - - - - - - - - - - |
| 16-13-320-007-0000 16-23-106-020-0000 16-23-306-008-0000 16-23-306-008-0000 16-23-306-015-0000 16-23-306-015-0000 16-23-305-015-0000 16-23-305-041-0000 16-23-305-041-0000 16-23-400-03-0000 16-15-416-022-0000 16-15-427-036-0000 16-15-427-036-0000 16-22-215-018-0000 16-22-203-036-0000 16-15-412-010-0000 16-15-412-010-0000 16-15-412-010-0000 16-15-412-010-0000 16-15-412-010-0000 16-15-412-010-0000 16-15-412-010-0000 16-15-312-035-00000 16-15-312-035-00000 | 1245 S MILLARD AVE 4042 W POLK ST 1623 S LAWNDALE AVE 1421 S TRUMBULL AVE 1413 S CENTRAL PARK AVE 1601 S RIDGEWAY AVE 3155 W OGDEN AVE 1648 S DRAKE AVE 4228 W TAYLOR ST 1634 S LAWNDALE AVE 4114 W ROOSEVELT RD 1353 S KOMENSKY AVE 1603 S CENTRAL PARK AVE 4035 W FIFTH AVE 4214 W FIFTH AVE 4216 W FIFTH AVE 4706 W FIFTH AVE | Owned by City | RS-3 RT-4 RT-4 RT-4 RT-4 B3-2 B3-2 RT-4 M1-2 RT-4 C1-2 RT-4 B3-2 RT-4 RT-4 | 24 WEST GARFIELD PARK 24 NORTH LAWNDALE 24 NORTH LAWNDALE 24 NORTH LAWNDALE 24 EAST GARFIELD PARK 24 NORTH LAWNDALE 24 NORTH LAWNDALE 24 NORTH LAWNDALE 24 WEST GARFIELD PARK 24 NORTH LAWNDALE 24 WEST GARFIELD PARK 24 NORTH LAWNDALE 24 WEST GARFIELD PARK 24 WEST GARFIELD PARK | Partially Verified Partially Verified Unverified - Partially Verified Unverified - Partially Verified - Partially Verified - Unverified - Unverified - Partially Verified Unverified - Partially Verified Unverified - Partially Verified Unverified - Partially Verified Partially Verified Partially Verified Partially Verified | 2/8/1982 - - - - - 2/18/1986 - 6/8/1987 - - - 8/24/2004 - |
| 16-13-320-007-0000 16-23-106-020-0000 16-13-413-028-0000 16-23-306-008-0000 16-23-310-0000 16-23-306-015-0000 16-13-305-041-0000 16-23-305-041-0000 16-23-305-041-0000 16-23-400-063-0000 16-15-416-022-0000 16-15-416-022-0000 16-23-305-032-0000 16-15-412-010-0000 16-23-400-001-0000 16-23-400-001-0000 16-15-412-010-0000 16-15-412-013-0000 16-15-13-13-035-0000 16-15-13-13-035-0000 16-15-1312-035-0000 16-15-1312-035-0000 | 1245 S MILLARD AVE 4042 W POLK ST 1623 S LAWNDALE AVE 1421 S TRUMBULL AVE 1649 S LAWNDALE AVE 135 S CENTRAL PARK AVE 1315 S CORTRAL PARK AVE 3155 W OGDEN AVE 1488 S DRAKE AVE 4228 W TAYLOR ST 1634 S LAWNDALE AVE 4114 W RODSEVELT RD 1353 S KOMENSKY AVE 1603 S CENTRAL PARK AVE 4035 W FIFTH AVE 1246 S KEELER AVE 4214 W FIFTH AVE 4716 W FIFTH AVE 814 S PULSSKI RD | Owned by City | RS-3 RT-4 RT-4 RT-4 RT-4 B3-2 B3-2 RT-4 M1-2 RT-4 C1-2 RT-4 B3-2 RT-4 RT-4 RT-4 RT-4 M1-2 B3-2 | 24 WEST GARFIELD PARK 24 NORTH LAWNDALE 24 NORTH LAWNDALE 24 NORTH LAWNDALE 24 FAST GARFIELD PARK 24 NORTH LAWNDALE 24 WEST GARFIELD PARK 24 NORTH LAWNDALE 24 NORTH LAWNDALE 24 NORTH LAWNDALE 24 WEST GARFIELD PARK 24 NORTH LAWNDALE 24 WEST GARFIELD PARK 24 NORTH LAWNDALE 24 WEST GARFIELD PARK 24 AUSTIN 24 WEST GARFIELD PARK 24 AUSTIN 24 WEST GARFIELD PARK | Partially Verified Partially Verified Unverified - Partially Verified Partially Verified Unverified - Partially Verified - Partially Verified - Unverified - Unverified - Unverified - Partially Verified - Partially Verified Unverified - Unverified - Unverified - Unverified - Unverified - Partially Verified - Partially Verified - Partially Verified - Partially Verified - Unverified - Unverified - Unverified - Unverified - Unverified - | 2/8/1982 - - - - - 2/18/1986 - 6/8/1987 - - - 8/24/2004 - |
| 16-13-320-007-0000 16-23-106-020-0000 16-13-413-028-0000 16-23-306-008-0000 16-23-306-008-0000 16-23-306-015-0000 16-13-404-005-0000 16-23-305-041-0000 16-23-305-041-0000 16-23-400-063-0000 16-15-416-022-0000 16-15-427-036-0000 16-15-427-036-0000 16-15-427-036-0000 16-15-412-010-0000 16-15-412-010-0000 16-15-412-010-0000 16-15-412-010-0000 16-15-412-010-0000 16-15-412-010-0000 16-15-412-010-0000 16-15-412-010-0000 16-15-412-010-0000 16-15-412-010-0000 16-15-412-010-0000 16-15-412-010-0000 16-15-412-010-0000 16-15-412-010-0000 16-15-412-010-0000 16-15-412-010-0000 16-15-412-010-0000 16-15-412-010-0000 16-15-412-010-0000 16-15-412-010-0000 | 1245 S MILLARD AVE 4042 W POLK ST 1623 S LAWNDALE AVE 1421 S TRUMBULL AVE 1649 S LAWNDALE AVE 713 S CENTRAL PARK AVE 1601 S RIDGEWAY AVE 3155 W OGDEN AVE 1648 S DRAKE AVE 4228 W TAYLOR ST 1634 S LAWNDALE AVE 4114 W ROOSEVELT RD 1353 S KOMENSKY AVE 1603 S CENTRAL PARK AVE 4035 W FIFTH AVE 1246 S KEELER AVE 4214 W FIFTH AVE 4706 W FIFTH AVE 4145 PULASKI RD 1618 S RIDGEWAY AVE | Owned by City | RS-3 RT-4 RT-4 RT-4 RT-4 B3-2 B3-2 RT-4 C1-2 RT-4 B3-2 RT-4 B3-2 RT-4 RT-4 M1-2 B3-2 RT-4 | 24 WEST GARFIELD PARK 24 NORTH LAWNDALE 24 NORTH LAWNDALE 24 NORTH LAWNDALE 24 EAST GARFIELD PARK 24 NORTH LAWNDALE 24 WEST GARFIELD PARK 24 NORTH LAWNDALE 24 WEST GARFIELD PARK 24 AUSTIN 24 WEST GARFIELD PARK 24 NORTH LAWNDALE 24 WEST GARFIELD PARK 24 NORTH LAWNDALE 24 WEST GARFIELD PARK 24 NORTH LAWNDALE 24 EAST GARFIELD PARK 24 NORTH LAWNDALE | Partially Verified Partially Verified Unverified Partially Verified Unverified Partially Verified Unverified | 2/8/1982 - - - 2/18/1986 - 6/8/1987 - - 8/24/2004 - 10/14/1977 - |
| 16-13-320-007-0000 16-23-106-020-0000 16-13-413-028-0000 16-23-306-008-0000 16-23-306-015-0000 16-13-410-0000 16-13-404-005-0000 16-13-305-041-0000 16-23-305-041-0000 16-23-305-032-0000 16-15-416-022-0000 16-15-427-036-0000 16-15-427-036-0000 16-15-427-036-0000 16-15-427-036-0000 16-15-412-010-0000 16-15-412-010-0000 16-15-412-010-0000 16-15-414-047-0000 16-15-312-035-0000 16-15-312-035-0000 16-15-314-047-0000 16-13-314-047-0000 16-13-312-035-0000 16-13-312-035-0000 16-13-312-035-0000 16-13-312-035-0000 16-13-312-035-0000 16-13-312-035-0000 16-13-312-035-0000 16-13-312-035-0000 16-13-312-035-0000 16-13-312-035-0000 16-13-312-035-0000 16-13-312-035-0000 16-13-312-035-0000 16-13-312-035-0000 16-13-312-035-0000 16-13-312-035-0000 | 1245 S MILLARD AVE 4042 W POLK ST 1623 S LAWNDALE AVE 1421 S TRUMBULL AVE 1649 S LAWNDALE AVE 1610 S RIDGEWAY AVE 1355 W OGDEN AVE 1668 S PORAKE AVE 4228 W TAYLOR ST 1634 S LAWNDALE AVE 4114 W ROOSEVELT RD 1353 S KOMENSKY AVE 1603 S CENTRAL PARK AVE 4035 W FIFTH AVE 1246 S KEELER AVE 4214 W FIFTH AVE 4706 W FIFTH AVE 1361 S ROMENSKY AVE 1561 S KEELER AVE 1214 S REGEWAY AVE 1501 W FIFTH AVE 1501 S REGEWAY AVE 1501 W LEXINGTON ST 1505 M POLK ST 1505 S TRUMBULL AVE | Owned by City | RS-3 RT-4 RT-4 RT-4 RT-4 B3-2 B3-2 RT-4 C1-2 RT-4 B3-2 RT-4 RT-4 M1-2 B3-2 RT-4 RT-4 M1-2 B3-2 RT-4 | 24 WEST GARFIELD PARK 24 NORTH LAWNDALE 24 WEST GARFIELD PARK 24 NORTH LAWNDALE 24 WEST GARFIELD PARK 24 NORTH LAWNDALE 24 EAST GARFIELD PARK 24 NORTH LAWNDALE 24 EAST GARFIELD PARK 24 WEST GARFIELD PARK 24 NORTH LAWNDALE 24 EAST GARFIELD PARK 24 NORTH LAWNDALE | Partially Verified Partially Verified Partially Verified Partially Verified Unverified Partially Verified Partially Verified Unverified Unverified Unverified Partially Verified Unverified Unverified Unverified Unverified Unverified Unverified Unverified Unverified Unverified Partially Verified Unverified Partially Verified Unverified Unverified Unverified Partially Verified Partially Verified | 2/8/1982 - - - 2/18/1986 - 6/8/1987 - - 8/24/2004 - 10/14/1977 - |
| 16-13-320-007-0000 16-23-106-020-0000 16-23-106-020-0000 16-23-306-008-0000 16-23-306-008-0000 16-23-306-015-0000 16-23-305-015-0000 16-23-305-015-0000 16-23-305-041-0000 16-23-400-063-0000 16-15-416-022-0000 16-15-416-022-0000 16-15-427-036-0000 16-15-427-036-0000 16-15-412-010-0000 16-15-412-010-0000 16-15-412-010-0000 16-15-414-047-0000 16-15-414-047-0000 16-13-414-047-0000 16-13-414-07-0000 16-13-417-015-0000 16-13-32-00000 16-14-408-022-0000 16-15-1417-015-0000 | 1245 S MILLARD AVE 4042 W POLK ST 1623 S LAWNDALE AVE 1621 S TRUMBULL AVE 1649 S LAWNDALE AVE 1733 S CENTRAL PARK AVE 1601 S RIDGEWAY AVE 3155 W OGDEN AVE 1648 S DRAKE AVE 4228 W TAYLOR ST 1634 S LAWNDALE AVE 4114 W ROOSEVELT RD 1353 S KOMENSKY AVE 1603 S CENTRAL PARK AVE 4035 W FIFTH AVE 1246 S KEELER AVE 4214 W FIFTH AVE 4706 W FIFTH AVE 814 S PULASKI RD 1618 S RIDGEWAY AVE 3501 W LEXINGTON ST 3956 W POLK ST 1449 S TRUMBULL AVE 3908 W GRENSHAW ST | Owned by City | RS-3 RT-4 RT-4 RT-4 B3-2 B3-2 RT-4 M1-2 RT-4 B3-2 RT-4 RT-4 RT-4 RT-4 RT-4 RT-4 RT-4 RT-4 | 24 WEST GARFIELD PARK 24 NORTH LAWNDALE 24 NORTH LAWNDALE 24 NORTH LAWNDALE 24 EAST GARFIELD PARK 24 NORTH LAWNDALE 24 WEST GARFIELD PARK 24 NORTH LAWNDALE 24 WEST GARFIELD PARK 24 NORTH LAWNDALE 24 WEST GARFIELD PARK 24 AUSTIN 24 WEST GARFIELD PARK 24 NORTH LAWNDALE 24 RAST GARFIELD PARK 25 CARFIELD PARK 26 NORTH LAWNDALE 26 TARFIELD PARK 27 NORTH LAWNDALE 28 CAST GARFIELD PARK 28 NORTH LAWNDALE 29 CAST GARFIELD PARK 24 NORTH LAWNDALE 24 NORTH LAWNDALE | Partially Verified Partially Verified Onverified Partially Verified Partially Verified Unverified Partially Verified Partially Verified Onverified Unverified Onverified Partially Verified Partially Verified Unverified Unverified Unverified Unverified Onverified Partially Verified Partially Verified Unverified Unverified Unverified Unverified Unverified Unverified Onverified Onverified Onverified Unverified | 2/8/1982 - - 2/18/1986 - 6/8/1987 - 8/24/2004 - 10/14/1977 - - 6/7/1979 - |
| 16-13-320-007-0000 16-23-106-020-0000 16-23-306-008-0000 16-23-306-008-0000 16-23-306-015-0000 16-23-306-015-0000 16-23-305-041-0000 16-23-305-041-0000 16-23-305-032-0000 16-13-416-022-0000 16-13-416-022-0000 16-13-416-022-0000 16-13-417-010-0000 16-23-305-032-0000 16-15-412-010-0000 16-15-412-010-0000 16-15-412-010-0000 16-15-312-035-0000 16-15-312-035-0000 16-15-312-035-0000 16-15-312-035-0000 16-15-312-035-0000 16-15-312-035-0000 16-15-312-035-0000 16-15-312-035-0000 16-15-312-035-0000 16-15-312-035-0000 16-15-312-035-0000 16-15-312-035-0000 16-15-312-035-0000 16-13-312-035-0000 16-14-038-020-0000 16-14-33-044-0000 16-14-323-044-0000 16-12-12-17-015-0000 16-12-12-17-015-0000 16-12-12-17-015-0000 | 1245 S MILLARD AVE 4042 W POLK ST 1623 S LAWNDALE AVE 1421 S TRUMBULL AVE 1649 S LAWNDALE AVE 135 S CENTRAL PARK AVE 1601 S RIDGEWAY AVE 3155 W OGDEN AVE 4228 W TAYLOR ST 1634 S LAWNDALE AVE 4114 W RODSEVELT RD 1353 S KOMENSKY AVE 1603 S CENTRAL PARK AVE 4035 W FIFTH AVE 1246 S KEELER AVE 4214 W FIFTH AVE 4216 W FIFTH AVE 1618 S RIDGEWAY AVE 1618 S RIDGEWAY AVE 1618 S RIDGEWAY AVE 1618 S RIDGEWAY AVE 1619 S RIDGEWAY AVE 16 | Owned by City | RS-3 RT-4 RT-4 RT-4 RT-4 B3-2 B3-2 RT-4 M1-2 RT-4 B3-2 RT-4 RT-4 M1-2 B3-2 RT-4 RT-4 RT-4 RT-4 RT-4 RT-4 RT-4 RT-4 | 24 WEST GARFIELD PARK 24 NORTH LAWNDALE 24 NORTH LAWNDALE 24 NORTH LAWNDALE 24 EAST GARFIELD PARK 24 NORTH LAWNDALE 24 WEST GARFIELD PARK 24 NORTH LAWNDALE 24 WEST GARFIELD PARK 24 AUSTIN 24 WEST GARFIELD PARK 24 NORTH LAWNDALE 24 SAST GARFIELD PARK 24 NORTH LAWNDALE 24 EAST GARFIELD PARK 24 NORTH LAWNDALE 24 EAST GARFIELD PARK 24 NORTH LAWNDALE 24 EAST GARFIELD PARK 24 NORTH LAWNDALE | Partially Verified Unverified Unverified Partially Verified Partially Verified Partially Verified Unverified Partially Verified Unverified Unverified Partially Verified Unverified Partially Verified Unverified Partially Verified Partially Verified Partially Verified Partially Verified | 2/8/1982 - - - 2/18/1986 - 6/8/1987 - - 8/24/2004 - 10/14/1977 - |
| 16-13-320-007-0000 16-23-106-020-0000 16-23-306-008-0000 16-23-306-008-0000 16-23-306-015-0000 16-23-306-015-0000 16-23-306-015-0000 16-23-305-041-0000 16-23-305-041-0000 16-23-305-032-0000 16-15-416-022-0000 16-15-427-036-0000 16-15-427-036-0000 16-15-427-036-0000 16-15-427-036-0000 16-15-412-010-0000 16-15-412-010-0000 16-15-412-010-0000 16-15-414-047-0000 16-15-312-035-0000 16-15-312-035-0000 16-15-312-035-0000 16-15-312-035-0000 16-15-312-035-0000 16-15-312-035-0000 16-15-312-035-0000 16-15-312-035-0000 16-15-312-035-0000 16-15-312-035-0000 16-15-312-035-0000 16-13-312-035-0000 16-14-408-022-0000 16-13-312-035-0000 16-14-408-022-0000 16-14-408-022-0000 16-15-14-04-0000 16-22-17-015-0000 16-12-17-015-0000 16-22-17-015-0000 | 1245 S MILLARD AVE 4042 W POLK ST 1623 S LAWNDALE AVE 1621 S TRUMBULL AVE 1649 S LAWNDALE AVE 1601 S RIDGEWAY AVE 1315 S W OGDEN AVE 1601 S RIDGEWAY AVE 1355 W OGDEN AVE 1648 S DRAKE AVE 4228 W TAYLOR ST 1634 S LAWNDALE AVE 4114 W ROOSEVELT RD 1353 S KOMENSKY AVE 1603 S CENTRAL PARK AVE 4035 W FIFTH AVE 1246 S KEELER AVE 4214 W FIFTH AVE 814 S PULASKI RD 1618 S RIDGEWAY AVE 3501 W LEXINGTON ST 3956 W POLK ST 1449 S TRUMBULL AVE 3908 W GRENSHAW ST 14406 W 16TH ST 13517 W 12TH PL | Owned by City | RS-3 RT-4 RT-4 RT-4 RT-4 B3-2 B3-2 RT-4 C1-2 RT-4 B3-2 RT-4 RT-4 M1-2 B3-2 RT-4 RT-4 M1-2 B3-2 RT-4 | 24 WEST GARFIELD PARK 24 NORTH LAWNDALE 24 WEST GARFIELD PARK 24 NORTH LAWNDALE 24 EAST GARFIELD PARK 24 NORTH LAWNDALE | Partially Verified Partially Verified Partially Verified Partially Verified Partially Verified Unverified Partially Verified Unverified Unverified Partially Verified Unverified Partially Verified Unverified Partially Verified Unverified Unverified Partially Verified Unverified Partially Verified Unverified Unverified Unverified Unverified Unverified Unverified Unverified Unverified Unverified Partially Verified Unverified Unverified Unverified Unverified Unverified Unverified | 2/8/1982 - - 2/18/1986 - 6/8/1987 - 8/24/2004 - 10/14/1977 - - 6/7/1979 - |
| 16-13-320-007-0000 16-23-106-020-0000 16-23-306-008-0000 16-23-306-008-0000 16-23-306-015-0000 16-23-306-015-0000 16-23-305-015-0000 16-23-305-041-0000 16-23-305-041-0000 16-23-400-063-0000 16-15-416-022-0000 16-15-416-022-0000 16-15-427-036-0000 16-15-427-036-0000 16-15-421-010-0000 16-15-412-010-0000 16-15-412-010-0000 16-15-414-047-0000 16-15-414-047-0000 16-13-414-047-0000 16-13-413-04-04000 16-13-23-040-0000 16-13-23-040-0000 16-13-23-040-0000 16-13-312-035-0000 16-13-312-035-0000 16-13-312-035-0000 16-13-312-035-0000 16-13-312-035-0000 16-13-312-035-0000 16-13-312-035-0000 16-13-312-035-0000 16-13-312-035-0000 16-13-312-035-0000 16-13-312-035-00000 16-13-312-035-00000 16-13-312-035-00000000 16-13-312-035-0000000000000000000000000000000000 | 1245 S MILLARD AVE 4042 W POLK ST 1623 S LAWNDALE AVE 1421 S TRUMBULL AVE 1649 S LAWNDALE AVE 135 S CENTRAL PARK AVE 1601 S RIDGEWAY AVE 3155 W OGDEN AVE 1355 W OGDEN AVE 1485 S DRAKE AVE 4228 W TAYLOR ST 1634 S LAWNDALE AVE 4114 W ROOSEVELT RD 1353 S KOMENSKY AVE 1603 S CENTRAL PARK AVE 4035 W FIFTH AVE 1246 S KEELER AVE 4214 W FIFTH AVE 4706 W FIFTH AVE 814 S PULASKI RD 1618 S RIDGEWAY AVE 3501 W LEXINGTON ST 3956 W POLK ST 1449 S TRUMBULL AVE 3908 W GRENSHAW ST 4406 W 16TH ST 4406 W 16TH ST 1451 S RIDGEWAY AVE 1618 S RIDGEWAY AVE 1619 S HAMLIN AVE | Owned by City | RS-3 RT-4 RT-4 RT-4 RT-4 B3-2 B3-2 RT-4 C1-2 RT-4 B3-2 RT-4 RT-4 RT-4 RT-4 B3-2 RT-4 RT-4 B3-2 RT-4 RT-4 B3-2 RT-4 RT-4 | 24 WEST GARFIELD PARK 24 NORTH LAWNDALE 24 NORTH LAWNDALE 24 NORTH LAWNDALE 24 EAST GARFIELD PARK 24 NORTH LAWNDALE 24 WEST GARFIELD PARK 24 NORTH LAWNDALE 24 WEST GARFIELD PARK 24 NORTH LAWNDALE 24 WEST GARFIELD PARK 24 NORTH LAWNDALE | Partially Verified Partially Verified Partially Verified Partially Verified Unverified Partially Verified Unverified Unverified Partially Verified Partially Verified Partially Verified Unverified Unverified Unverified Unverified Unverified Unverified Unverified Partially Verified Partially Verified Unverified Partially Verified Partially Verified | 2/8/1982 - 2/18/1986 - 6/8/1987 - 8/24/2004 - 10/14/1977 - 6/7/1979 - |
| 16-13-320-007-0000 16-23-106-020-0000 16-23-306-008-0000 16-23-306-008-0000 16-23-306-015-0000 16-13-410-0000 16-23-305-041-0000 16-23-305-041-0000 16-23-305-041-0000 16-23-400-063-0000 16-15-416-022-0000 16-15-416-022-0000 16-15-412-010-0000 16-23-305-032-0000 16-15-412-010-0000 16-15-414-040-0000 16-23-304-0000 16-15-414-010-0000 16-15-414-010-0000 16-15-414-07-0000 16-13-304-0000 16-13-304-0000 16-13-304-0000 16-13-304-0000 16-13-312-035-0000 16-13-312-035-0000 16-13-312-035-0000 16-13-312-035-0000 16-13-312-035-0000 16-13-312-035-0000 16-13-312-035-0000 16-13-312-035-0000 16-13-312-035-0000 16-13-312-035-0000 16-13-312-035-0000 | 1245 S MILLARD AVE 4042 W POLK ST 1623 S LAWNDALE AVE 1421 S TRUMBULL AVE 1649 S LAWNDALE AVE 135 S CONTRAL PARK AVE 1601 S RIDGEWAY AVE 3155 W OGDEN AVE 4228 W TAYLOR ST 1634 S LAWNDALE AVE 4114 W RODSEVELT RD 1353 S KOMENSKY AVE 1603 S CENTRAL PARK AVE 4035 W FIFTH AVE 1246 S KEELER AVE 4214 W FIFTH AVE 4216 W FIFTH AVE 1563 S RIDGEWAY AVE 1563 S RIDGEWAY AVE 1563 S RIDGEWAY AVE 1570 W FIFTH AVE 1618 S RIDGEWAY AVE 1590 W POLK ST 1449 S TRUMBULL AVE 4300 W GRENSHAW ST 4406 W IFTH ST 4406 W IFTH ST 1517 W 12TH PL 1618 S RIDGEWAY ST 1519 S TRUMBULL AVE 1519 S HAMLIN AVE 1519 S HAMLIN AVE 1519 S HAMLIN AVE 1519 S HAMLIN AVE | Owned by City | RS-3 RT-4 RT-4 RT-4 RT-4 RT-4 B3-2 B3-2 RT-4 M1-2 RT-4 B3-2 RT-4 RT-4 RT-4 RT-4 RT-4 RT-4 RT-4 RT-4 | 24 WEST GARFIELD PARK 24 NORTH LAWNDALE 24 NORTH LAWNDALE 24 NORTH LAWNDALE 24 EAST GARFIELD PARK 24 NORTH LAWNDALE 24 WEST GARFIELD PARK 24 NORTH LAWNDALE 24 WEST GARFIELD PARK 24 NORTH LAWNDALE 24 WEST GARFIELD PARK 24 NORTH LAWNDALE 24 EAST GARFIELD PARK 24 NORTH LAWNDALE 24 EAST GARFIELD PARK 24 NORTH LAWNDALE | Partially Verified Unverified Unverified Partially Verified Partially Verified Partially Verified Unverified Partially Verified Partially Verified | 2/8/1982 - 2/18/1986 - 6/8/1987 - 8/24/2004 - 10/14/1977 - 6/7/1979 - 1/6/1984 - |
| 16-13-320-007-0000 16-23-106-020-0000 16-13-413-028-0000 16-23-306-008-0000 16-23-306-015-0000 16-13-410-0000 16-13-410-0000 16-13-305-041-0000 16-13-305-041-0000 16-13-410-0000 16-13-410-0000 16-15-410-0000 16-15-410-0000 16-15-410-0000 16-15-410-0000 16-15-410-0000 16-15-410-0000 16-15-410-0000 16-15-410-0000 16-15-410-0000 16-15-410-0000 16-15-410-0000 16-15-312-035-0000 16-15-312-035-0000 16-15-312-035-0000 16-15-312-035-0000 16-15-312-035-0000 16-15-312-035-0000 16-22-310-0000 16-23-310-0000 16-23-310-0000 16-23-300-0000 16-23-300-0000 16-23-300-0000 16-23-3000000 16-23-30000000000000000000000000000000000 | 1245 S MILLARD AVE 4042 W POLK ST 1623 S LAWNDALE AVE 1621 S TRUMBULL AVE 1649 S LAWNDALE AVE 1601 S RIDGEWAY AVE 1315 W OGDEN AVE 1601 S RIDGEWAY AVE 1355 W OGDEN AVE 1648 S DRAKE AVE 4228 W TAYLOR ST 1634 S LAWNDALE AVE 4114 W ROOSEVELT RD 1353 S KOMENSKY AVE 1603 S CENTRAL PARK AVE 4035 W FIFTH AVE 1246 S KEELER AVE 4214 W FIFTH AVE 814 S PULASKI RD 1618 S RIDGEWAY AVE 3501 W LEXINGTON ST 3956 W POLK ST 1449 S TRUMBULL AVE 3908 W GRENSHAW ST 4406 W 16TH ST 3517 W 12TH PL 1619 S HAMLIN AVE 1324 S KEDVALE AVE 801 S KARLOV AVE | Owned by City | RS-3 RT-4 RT-4 RT-4 RT-4 B3-2 B3-2 RT-4 C1-2 RT-4 B3-2 RT-4 RT-4 M1-2 B3-2 RT-4 RT-4 RT-4 RT-4 RT-4 RT-4 RT-4 RT-4 | 24 WEST GARFIELD PARK 24 NORTH LAWNDALE 24 WEST GARFIELD PARK 24 NORTH LAWNDALE 24 WEST GARFIELD PARK 24 NORTH LAWNDALE 24 WEST GARFIELD PARK 24 NORTH LAWNDALE | Partially Verified Unverified Unverified Partially Verified Unverified Partially Verified Unverified Unverified Unverified Unverified Partially Verified Unverified Unverified Partially Verified Unverified Unverified Unverified Unverified Unverified Unverified Unverified Unverified Unverified Partially Verified Unverified Partially Verified Unverified Partially Verified Partially Verified Partially Verified Partially Verified Partially Verified Partially Verified | 2/8/1982 - 2/18/1986 - 6/8/1987 - 8/24/2004 - 10/14/1977 - 6/7/1979 - 1/6/1984 - 6/20/1978 - 9/4/1979 - |
| 16-13-320-007-0000 16-23-106-020-0000 16-23-106-020-0000 16-23-306-008-0000 16-23-306-008-0000 16-23-306-015-0000 16-23-305-015-0000 16-23-305-015-0000 16-23-305-041-0000 16-23-400-063-0000 16-15-416-022-0000 16-15-416-022-0000 16-15-427-036-0000 16-15-427-036-0000 16-15-427-036-0000 16-15-412-010-0000 16-15-412-010-0000 16-15-414-047-0000 16-15-414-047-0000 16-13-414-047-0000 16-13-414-047-0000 16-13-414-047-0000 16-13-414-047-0000 16-13-312-035-0000 16-13-312-035-0000 16-13-312-035-0000 16-13-312-035-0000 16-13-312-035-0000 16-13-312-035-0000 16-13-312-035-0000 16-13-312-035-0000 16-13-312-035-0000 16-13-312-035-0000 16-13-312-035-0000 16-13-312-035-0000 16-13-312-035-0000 16-13-312-035-00000 16-13-312-035-0000 16-13-312-035-0000 16-13-312-035-0000 16-23-304-00000 16-23-304-00000 16-23-304-000000 16-23-304-00000000000000000000000000000000 | 1245 S MILLARD AVE 4042 W POLK ST 1623 S LAWNDALE AVE 1421 S TRUMBULL AVE 1649 S LAWNDALE AVE 135 S CENTRAL PARK AVE 1601 S RIDGEWAY AVE 3155 W OGDEN AVE 1355 W OGDEN AVE 1484 S DRAKE AVE 4228 W TAYLOR ST 1634 S LAWNDALE AVE 4114 W ROOSEVELT RD 1333 S KOMENSKY AVE 1603 S CENTRAL PARK AVE 4035 W FIFTH AVE 1246 S KEELER AVE 4214 W FIFTH AVE 4216 S FULLSKI RD 1618 S RIDGEWAY AVE 3501 W LEXINGTON ST 3956 W POLK ST 1449 S TRUMBULL AVE 3908 W GRENSHAW ST 4406 W 16TH ST 3517 W 12TH PL 1619 S HAMLIN AVE 1324 S KEDVALE AVE 801 S KARLOV AVE | Owned by City | RS-3 RT-4 RT-4 RT-4 RT-4 RT-2 B3-2 RT-4 M1-2 RT-4 C1-2 RT-4 B3-2 RT-4 RT-4 RT-4 RT-4 RT-4 B3-2 RT-4 RT-4 RT-4 RT-4 RT-4 RT-4 RT-4 RT-4 | 24 WEST GARFIELD PARK 24 NORTH LAWNDALE 24 NORTH LAWNDALE 24 NORTH LAWNDALE 24 EAST GARFIELD PARK 24 NORTH LAWNDALE 24 WEST GARFIELD PARK 24 NORTH LAWNDALE 24 WEST GARFIELD PARK 24 NORTH LAWNDALE 24 WEST GARFIELD PARK 24 NORTH LAWNDALE 24 WEST GARFIELD PARK 24 WEST GARFIELD PARK 24 NORTH LAWNDALE 24 NORTH LAWNDALE 24 NORTH LAWNDALE 24 NORTH LAWNDALE | Partially Verified Partially Verified Partially Verified Partially Verified Unverified Partially Verified Unverified Unverified Unverified Unverified Unverified Unverified Unverified Partially Verified Unverified Partially Verified | 2/8/1982 - 2/18/1986 - 6/8/1987 - 8/24/2004 - 10/14/1977 - 6/7/1979 - 1/6/1984 - |
| 16-13-320-007-0000 16-23-106-020-0000 16-23-3106-020-0000 16-23-306-008-0000 16-23-306-008-0000 16-23-306-015-0000 16-13-404-005-0000 16-23-305-041-0000 16-23-305-041-0000 16-23-305-032-0000 16-15-416-022-0000 16-15-417-036-0000 16-15-417-036-0000 16-15-417-036-0000 16-15-417-036-0000 16-15-417-036-0000 16-15-417-036-0000 16-15-417-036-0000 16-15-417-036-0000 16-15-417-036-0000 16-15-417-036-0000 16-15-312-035-0000 16-15-312-035-0000 16-15-312-035-0000 16-15-312-035-0000 16-15-312-035-0000 16-15-312-035-0000 16-15-312-035-0000 16-15-312-035-0000 16-15-312-035-0000 16-15-312-035-0000 16-15-312-035-0000 16-15-312-035-0000 16-15-312-035-0000 16-15-312-035-0000 16-15-312-035-0000 16-15-312-035-0000 16-15-312-035-0000 16-15-312-035-0000 16-23-105-00000 16-23-105-00000 16-23-105-00000 16-23-105-00000 16-23-105-00000 | 1245 S MILLARD AVE 4042 W POLK ST 1623 S LAWNDALE AVE 1421 S TRUMBULL AVE 1649 S LAWNDALE AVE 135 S CENTRAL PARK AVE 1601 S RIDGEWAY AVE 3155 W OGDEN AVE 4228 W TAYLOR ST 1634 S LAWNDALE AVE 4114 W RODSEVELT RD 1353 S KOMENSKY AVE 1603 S CENTRAL PARK AVE 4035 W FIFTH AVE 1246 S KEELER AVE 4214 W FIFTH AVE 4214 W FIFTH AVE 1563 S RIDGEWAY AVE 1563 S RIDGEWAY AVE 1591 W FISH AVE 1618 S RIDGEWAY AVE 1591 W FISH AVE 1591 S HAMILIN AVE 1592 S KERNSHAW ST 1619 S HAMILIN AVE 1593 S KARLOV AVE 1545 S KARLOV AVE 1245 S KARLOV AVE 1245 S KARLOV AVE 1245 S KARLOV AVE | Owned by City | RS-3 RT-4 RT-4 RT-4 RT-4 RT-4 B3-2 RT-4 C1-2 RT-4 B3-2 RT-4 RT-4 RT-4 RT-4 RT-4 RT-4 RT-4 RT-4 | 24 WEST GARFIELD PARK 24 NORTH LAWNDALE 24 NORTH LAWNDALE 24 NORTH LAWNDALE 24 EAST GARFIELD PARK 24 NORTH LAWNDALE 24 WEST GARFIELD PARK 24 NORTH LAWNDALE 24 WEST GARFIELD PARK 24 NORTH LAWNDALE 24 WEST GARFIELD PARK 24 NORTH LAWNDALE 24 EAST GARFIELD PARK 24 NORTH LAWNDALE 24 PAST GARFIELD PARK 24 NORTH LAWNDALE | Partially Verified Unverified Unverified Partially Verified Partially Verified Partially Verified Unverified Partially Verified | 2/8/1982 - 2/18/1986 - 6/8/1987 - 8/24/2004 - 10/14/1977 - 6/7/1979 - 1/6/1984 - 6/20/1978 - 9/4/1979 - |
| 16-13-320-007-0000 16-23-106-020-0000 16-13-413-028-0000 16-23-306-008-0000 16-23-306-015-0000 16-13-410-0000 16-13-404-005-0000 16-13-305-041-0000 16-23-305-041-0000 16-13-410-0000 16-13-410-0000 16-13-410-0000 16-13-410-0000 16-13-410-0000 16-13-410-0000 16-13-410-0000 16-13-410-0000 16-13-410-0000 16-13-410-0000 16-13-410-0000 16-13-410-0000 16-13-410-0000 16-13-410-0000 16-13-410-0000 16-13-410-0000 16-13-410-0000 16-13-410-0000 16-13-410-0000 16-13-410-0000 16-13-410-0000 16-13-410-0000 16-13-410-0000 16-13-410-0000 16-13-310-0000 16-13-310-0000 16-13-310-0000 16-13-310-0000 16-13-310-0000 16-13-310-0000 16-13-310-0000 16-13-310-00000 16-13-310-00000 16-13-310-00000 16-13-310-00000 16-13-310-000000 16-13-310-000000000000000000000000000000 | 1245 S MILLARD AVE 4042 W POLK ST 1623 S LAWNDALE AVE 1621 S TRUMBULL AVE 1649 S LAWNDALE AVE 1601 S RIDGEWAY AVE 1315 W OGDEN AVE 1601 S RIDGEWAY AVE 1355 W OGDEN AVE 1648 S DRAKE AVE 4228 W TAYLOR ST 1634 S LAWNDALE AVE 4114 W ROOSEVELT RD 1353 S KOMENSKY AVE 1603 S CENTRAL PARK AVE 4035 W FIFTH AVE 1246 S KEELER AVE 4214 W FIFTH AVE 814 S PULASKI RD 1618 S RIDGEWAY AVE 3501 W LEXINGTON ST 3956 W POLK ST 1449 S TRUMBULL AVE 3908 W GRENSHAW ST 4406 W 16TH ST 1495 TRUMBULL AVE 3908 W GRENSHAW ST 4406 W 16TH ST 1517 W 12TH PL 1619 S HAMLIN AVE 1324 S KEDVALE AVE 801 S KARLOV AVE 1245 S KARLOV AVE 1215 S LAWNDALE AVE 4714 W FIFTH AVE | Owned by City | RS-3 RT-4 RT-4 RT-4 RT-4 RT-4 B3-2 RT-4 M1-2 RT-4 C1-2 RT-4 B3-2 RT-4 RT-4 M1-2 B3-2 RT-4 RT-4 M1-2 B3-2 RT-4 RT-4 RT-4 RT-4 RT-4 RT-4 RT-4 RT-4 | 24 WEST GARFIELD PARK 24 NORTH LAWNDALE 24 WEST GARFIELD PARK 24 NORTH LAWNDALE 24 WEST GARFIELD PARK 24 NORTH LAWNDALE 24 WEST GARFIELD PARK 24 NORTH LAWNDALE 24 EAST GARFIELD PARK 24 NORTH LAWNDALE | Partially Verified Unverified Unverified Unverified Partially Verified Unverified Partially Verified Unverified Unverified Unverified Unverified Partially Verified Unverified Unverified Unverified Unverified Unverified Unverified Unverified Unverified Unverified Partially Verified Unverified Partially Verified Unverified Partially Verified Unverified Unverified | 2/8/1982 - 2/18/1986 - 6/8/1987 - 8/24/2004 - 10/14/1977 - 6/7/1979 - 1/6/1984 - 6/20/1978 - 9/4/1979 - |
| 16-13-320-007-0000 16-23-106-020-0000 16-23-3106-020-0000 16-23-306-008-0000 16-23-306-008-0000 16-23-306-015-0000 16-23-305-041-0000 16-23-305-041-0000 16-23-305-041-0000 16-23-305-041-0000 16-23-305-032-0000 16-15-416-022-0000 16-15-417-010-0000 16-23-305-032-0000 16-15-412-010-0000 16-15-412-010-0000 16-15-412-010-0000 16-15-412-010-0000 16-15-312-035-00000 16-15-404-038-0000 16-15-312-035-00000 16-15-312-035-00000 16-15-312-035-00000 16-15-312-035-00000 16-15-312-035-00000 16-15-404-000000 16-22-212-034-00000 16-22-310-10000000000000000000000000000000 | 1245 S MILLARD AVE 4042 W POLK ST 1623 S LAWNDALE AVE 1421 S TRUMBULL AVE 1649 S LAWNDALE AVE 135 S CENTRAL PARK AVE 1601 S RIDGEWAY AVE 3155 W OGDEN AVE 1355 W OGDEN AVE 1484 S DRAKE AVE 4228 W TAYLOR ST 1634 S LAWNDALE AVE 4114 W ROOSEVELT RD 1333 S KOMENSKY AVE 1603 S CENTRAL PARK AVE 4035 W FIFTH AVE 1246 S KEELER AVE 4214 W FIFTH AVE 4216 S FULASKI RD 1618 S RIDGEWAY AVE 3501 W LEXINGTON ST 3956 W POLK ST 1449 S TRUMBULL AVE 3908 W GRENSHAW ST 4406 W 16TH ST 3517 W 12TH PL 1619 S HAMLIN AVE 1324 S KEDVALE AVE 801 S KARLOV AVE 1245 S KARLOV AVE 1245 S LAWNDALE AVE 4000 W TAYLOR ST | Owned by City | RS-3 RT-4 RT-4 RT-4 RT-4 RT-2 B3-2 B3-2 RT-4 M1-2 RT-4 B3-2 RT-4 RT-4 RT-4 RT-4 RT-4 RT-4 B3-2 RT-4 RT-4 RT-4 RT-4 B3-1 RT-4 RT-4 RT-4 RT-4 RT-4 RT-4 RT-4 RT-4 | 24 WEST GARFIELD PARK 24 NORTH LAWNDALE 24 NORTH LAWNDALE 24 NORTH LAWNDALE 24 EAST GARFIELD PARK 24 NORTH LAWNDALE 24 WEST GARFIELD PARK 24 NORTH LAWNDALE 25 NORTH LAWNDALE 26 NORTH LAWNDALE 26 NORTH LAWNDALE 27 NORTH LAWNDALE 27 NORTH LAWNDALE 27 NORTH LAWNDALE 28 NOR | Partially Verified Unverified Unverified Unverified Unverified Unverified Partially Verified Partially Verified Partially Verified Partially Verified Unverified Partially Verified Unverified Unverified Unverified Unverified Unverified | 2/8/1982 - 2/18/1986 - 6/8/1987 - 8/24/2004 - 10/14/1977 - 6/7/1979 - 1/6/1984 - 6/20/1978 - 9/4/1979 - |
| 16-13-320-007-0000 16-23-106-020-0000 16-13-413-028-0000 16-23-306-008-0000 16-23-306-008-0000 16-23-306-015-0000 16-13-404-005-0000 16-13-404-005-0000 16-13-416-022-0000 16-15-416-022-0000 16-15-417-00000 16-15-417-00000 16-15-417-00000 16-15-417-0000000 16-15-417-00000000000000000000000000000000000 | 1245 S MILLARD AVE 4042 W POLK ST 1623 S LAWNDALE AVE 1421 S TRUMBULL AVE 1649 S LAWNDALE AVE 1713 S CENTRAL PARK AVE 1601 S RIDGEWAY AVE 1355 W OGDEN AVE 1648 S DRAKE AVE 4228 W TAYLOR ST 1634 S LAWNDALE AVE 4114 W ROOSEVELT RD 1353 S KOMENSKY AVE 1603 S CENTRAL PARK AVE 4035 W FIFTH AVE 4214 W FIFTH AVE 4706 W FIFTH AVE 4716 W FIFTH AVE 1501 S LENTRAL PARK ST 1618 S RIDGEWAY AVE 1501 W LEXINGTON ST 1505 W FIFTH AVE 1501 W LEXINGTON ST 1505 W GRENSHAW ST 1449 S TRUMBULL AVE 1503 W GRENSHAW ST 1406 W 1617 ST 1517 W 12TH PL 1619 S HAMILIN AVE 1324 S KEDVALE AVE 801 S KARLOV AVE 1245 S KARLOV AVE 1245 S KARLOV AVE 1245 S KARLOV AVE 1245 S KARLOV AVE 1240 S W TAYLOR ST 1440 S DIGHT AVE 4714 W FIFTH AVE 4714 W FIFTH AVE 4714 W FIFTH AVE 4700 W TAYLOR ST 1440 S DRAKE AVE | Owned by City | RS-3 RT-4 RT-4 RT-4 RT-4 RT-4 RT-2 B3-2 RT-4 M1-2 RT-4 B3-2 RT-4 RT-4 RT-4 RT-4 RT-4 RT-4 RT-4 RT-4 | 24 WEST GARFIELD PARK 24 NORTH LAWNDALE 24 NORTH LAWNDALE 24 NORTH LAWNDALE 24 EAST GARFIELD PARK 24 NORTH LAWNDALE 24 WEST GARFIELD PARK 24 NORTH LAWNDALE 24 WEST GARFIELD PARK 24 NORTH LAWNDALE 24 WEST GARFIELD PARK 24 NORTH LAWNDALE 24 EAST GARFIELD PARK 24 NORTH LAWNDALE 24 PAST GARFIELD PARK 24 NORTH LAWNDALE 25 NORTH LAWNDALE 26 NORTH LAWNDALE 27 NORTH LAWNDALE 28 NORTH LAWNDALE 29 NORTH LAWNDALE 24 NORTH LAWNDALE 24 NORTH LAWNDALE 24 NORTH LAWNDALE 25 NORTH LAWNDALE 26 NORTH LAWNDALE 27 NORTH LAWNDALE 27 NORTH LAWNDALE 28 NORTH LAWNDALE 29 NORTH LAWNDALE 24 NORTH LAWNDALE | Partially Verified Unverified Unverified Partially Verified Partially Verified Unverified Partially Verified Unverified Partially Verified Partially Verified Unverified Unverified Unverified Unverified Unverified Partially Verified Unverified Unverified Partially Verified | 2/8/1982 - 2/18/1986 - 6/8/1987 - 8/24/2004 - 10/14/1977 - 6/7/1979 - 1/6/1984 - 6/20/1978 - 9/4/1979 - 5/27/1981 - |
| 16-13-320-007-0000 16-23-106-020-0000 16-23-306-008-0000 16-23-306-008-0000 16-23-306-015-0000 16-23-306-015-0000 16-23-305-041-0000 16-23-305-041-0000 16-23-305-041-0000 16-23-305-032-0000 16-15-416-022-0000 16-15-427-036-0000 16-15-427-036-0000 16-15-427-036-0000 16-15-427-036-0000 16-15-427-036-0000 16-15-427-036-0000 16-15-427-036-0000 16-15-427-036-0000 16-15-427-036-0000 16-15-427-036-0000 16-15-427-036-0000 16-15-312-035-0000 16-15-312-035-0000 16-15-312-035-0000 16-23-304-027-0000 16-23-304-027-0000 16-23-304-006-0000 16-23-304-006-0000 16-23-305-009-0000 16-23-105-009000 16-23-105-0090000 16-23-105-0090000 16-23-105-0090000 16-23-105-0090000 16-23-105-0090000 16-23-117-041-00000 16-23-105-0090000 16-23-117-041-00000 16-23-115-041-05-00000 16-23-115-041-05-00000 16-23-115-041-05-00000 16-23-115-041-05-00000 16-23-115-041-05-00000 16-23-115-041-05-00000 16-23-115-041-05-00000 16-23-115-041-05-00000 16-23-115-041-05-00000 16-23-115-041-05-00000 16-23-115-041-05-00000 16-23-115-041-05-00000 16-23-214-05-00000 16-23-214-05-00000 16-23-214-05-00000 16-23-214-05-00000 | 1245 S MILLARD AVE 4042 W POLK ST 1623 S LAWNDALE AVE 1621 S TRUMBULL AVE 1649 S LAWNDALE AVE 1601 S RIDGEWAY AVE 1315 SW OGDEN AVE 1601 S RIDGEWAY AVE 1355 W OGDEN AVE 1648 S DRAKE AVE 4228 W TAYLOR ST 1634 S LAWNDALE AVE 4114 W ROOSEVELT RD 1353 S KOMENSKY AVE 1603 S CENTRAL PARK AVE 4035 W FIFTH AVE 1246 S KEELER AVE 4214 W FIFTH AVE 814 S PULASKI RD 1618 S RIDGEWAY AVE 3501 W LEXINGTON ST 3956 W POLK ST 1449 S TRUMBULL AVE 3908 W GRENSHAW ST 4406 W 16TH ST 3517 W 12TH PL 1619 S HAMLIN AVE 1324 S KEDVALE AVE 801 S KARLOV AVE 1245 S KARLOV AVE 1245 S KARLOV AVE 1215 S LAWNDALE AVE 4000 W TAYLOR ST 1440 S DRAKE AVE 4136 W 16TH ST | Owned by City | RS-3 RT-4 RT-4 RT-4 RT-4 RT-4 B3-2 B3-2 RT-4 M1-2 RT-4 B3-2 RT-4 RT-4 RT-4 RT-4 RT-4 RT-4 RT-4 RT-4 | 24 WEST GARFIELD PARK 24 NORTH LAWNDALE 24 NORTH LAWNDALE 24 NORTH LAWNDALE 24 EAST GARFIELD PARK 24 NORTH LAWNDALE 24 WEST GARFIELD PARK 24 NORTH LAWNDALE 24 WEST GARFIELD PARK 24 NORTH LAWNDALE 24 WEST GARFIELD PARK 24 NORTH LAWNDALE | Partially Verified Unverified Unverified Unverified Partially Verified Unverified Partially Verified Unverified Partially Verified Partially Verified Unverified Partially Verified Partially Verified Partially Verified Partially Verified Partially Verified Partially Verified | 2/8/1982 - 2/18/1986 - 6/8/1987 - 8/24/2004 - 10/14/1977 - 6/7/1979 - 1/6/1984 - 6/20/1978 - 9/4/1979 - |
| 16-13-320-007-0000 16-23-106-020-0000 16-23-3106-020-0000 16-23-306-008-0000 16-23-306-008-0000 16-23-306-015-0000 16-23-306-015-0000 16-23-305-041-0000 16-23-305-041-0000 16-23-400-063-0000 16-15-416-022-0000 16-15-416-022-0000 16-15-417-010-0000 16-15-417-010-0000 16-15-412-010-0000 16-15-412-010-0000 16-15-412-010-0000 16-15-412-010-0000 16-15-412-010-0000 16-15-412-010-0000 16-15-412-010-0000 16-15-112-010-0000 16-15-112-010-0000 16-15-112-010-0000 16-15-112-010-0000 16-15-112-010-0000 16-15-112-010-0000 16-15-112-010-0000 16-15-112-010-0000 16-11-112-010-0000 16-113-112-010-0000 16-113-112-010-0000 16-113-112-010-0000 16-113-112-010-0000 16-113-112-010-0000 16-113-112-010-0000 16-113-112-010-0000 16-113-112-010-0000 16-113-112-010-0000 16-113-112-010-0000 16-113-112-010-0000 16-113-112-010-0000 16-113-112-010-0000 16-113-112-010-0000 16-113-112-010-0000 16-113-112-010-0000 16-113-112-010-0000 16-113-112-010-0000 16-113-112-010-0000 16-113-112-010-0000 16-113-112-010-0000 16-113-112-010-0000 16-113-112-010-0000 16-113-112-010-0000 16-113-112-010-0000 | 1245 S MILLARD AVE 4042 W POLK ST 1623 S LAWNDALE AVE 1421 S TRUMBULL AVE 1649 S LAWNDALE AVE 135 S CONTRAL PARK AVE 1601 S RIDGEWAY AVE 3155 W OGDEN AVE 1355 W OGDEN AVE 1484 S DRAKE AVE 4228 W TAYLOR ST 1634 S LAWNDALE AVE 4114 W ROOSEVELT RD 1333 S KOMENSKY AVE 1603 S CENTRAL PARK AVE 4035 W FIFTH AVE 1246 S KEELER AVE 4214 W FIFTH AVE 4214 W FIFTH AVE 814 S PULASKI RD 1618 S RIDGEWAY AVE 3501 W LEXINGTON ST 3956 W POLK ST 1449 S TRUMBULL AVE 3908 W GRENSHAW ST 4406 W 16TH ST 1349 S TRUMBULL AVE 1349 S TRUMBULL AVE 1349 S TRUMBULL AVE 1349 S TRUMBULL AVE 1361 S KARLOV AVE 1245 S KARLOV AVE 1245 S KARLOV AVE 1245 S LAWNDALE AVE 4000 W TAYLOR ST 1440 S DRAKE AVE 4136 W 16TH ST 1343 S DRAKE AVE 4136 W 16TH ST 1343 S PAKELER AVE | Owned by City | RS-3 RT-4 RT-4 RT-4 RT-4 RT-4 RT-2 B3-2 RT-4 M1-2 RT-4 B3-2 RT-4 RT-4 RT-4 RT-4 RT-4 RT-4 RT-4 RT-4 | 24 WEST GARFIELD PARK 24 NORTH LAWNDALE 24 NORTH LAWNDALE 24 NORTH LAWNDALE 24 EAST GARFIELD PARK 24 NORTH LAWNDALE 24 WEST GARFIELD PARK 24 NORTH LAWNDALE 24 WEST GARFIELD PARK 24 NORTH LAWNDALE 24 WEST GARFIELD PARK 24 NORTH LAWNDALE 24 EAST GARFIELD PARK 24 NORTH LAWNDALE 24 PAST GARFIELD PARK 24 NORTH LAWNDALE 25 NORTH LAWNDALE 26 NORTH LAWNDALE 27 NORTH LAWNDALE 28 NORTH LAWNDALE 29 NORTH LAWNDALE 24 NORTH LAWNDALE 24 NORTH LAWNDALE 24 NORTH LAWNDALE 25 NORTH LAWNDALE 26 NORTH LAWNDALE 27 NORTH LAWNDALE 27 NORTH LAWNDALE 28 NORTH LAWNDALE 29 NORTH LAWNDALE 24 NORTH LAWNDALE | Partially Verified Unverified Unverified Unverified Unverified Unverified Partially Verified Unverified Unverified Unverified Unverified Partially Verified Partially Verified Partially Verified Partially Verified Partially Verified Partially Verified | 2/8/1982 - 2/18/1986 - 6/8/1987 - 8/24/2004 - 10/14/1977 - 6/7/1979 - 1/6/1984 - 6/20/1978 - 9/4/1979 - 5/27/1981 - |
| 16-13-320-007-0000 16-23-106-020-0000 16-23-306-008-0000 16-23-306-008-0000 16-23-306-015-0000 16-23-306-015-0000 16-23-305-041-0000 16-23-305-041-0000 16-23-305-041-0000 16-23-305-032-0000 16-15-416-022-0000 16-15-427-036-0000 16-15-427-036-0000 16-15-427-036-0000 16-15-427-036-0000 16-15-427-036-0000 16-15-427-036-0000 16-15-427-036-0000 16-15-427-036-0000 16-15-427-036-0000 16-15-427-036-0000 16-15-427-036-0000 16-15-312-035-0000 16-15-312-035-0000 16-15-312-035-0000 16-23-304-027-0000 16-23-304-027-0000 16-23-304-006-0000 16-23-304-006-0000 16-23-305-009-0000 16-23-105-009000 16-23-105-0090000 16-23-105-0090000 16-23-105-0090000 16-23-105-0090000 16-23-105-0090000 16-23-117-041-00000 16-23-105-0090000 16-23-117-041-00000 16-23-115-041-05-00000 16-23-115-041-05-00000 16-23-115-041-05-00000 16-23-115-041-05-00000 16-23-115-041-05-00000 16-23-115-041-05-00000 16-23-115-041-05-00000 16-23-115-041-05-00000 16-23-115-041-05-00000 16-23-115-041-05-00000 16-23-115-041-05-00000 16-23-115-041-05-00000 16-23-214-05-00000 16-23-214-05-00000 16-23-214-05-00000 16-23-214-05-00000 | 1245 S MILLARD AVE 4042 W POLK ST 1623 S LAWNDALE AVE 1621 S TRUMBULL AVE 1649 S LAWNDALE AVE 1601 S RIDGEWAY AVE 1315 SW OGDEN AVE 1601 S RIDGEWAY AVE 1355 W OGDEN AVE 1648 S DRAKE AVE 4228 W TAYLOR ST 1634 S LAWNDALE AVE 4114 W ROOSEVELT RD 1353 S KOMENSKY AVE 1603 S CENTRAL PARK AVE 4035 W FIFTH AVE 1246 S KEELER AVE 4214 W FIFTH AVE 814 S PULASKI RD 1618 S RIDGEWAY AVE 3501 W LEXINGTON ST 3956 W POLK ST 1449 S TRUMBULL AVE 3908 W GRENSHAW ST 4406 W 16TH ST 3517 W 12TH PL 1619 S HAMLIN AVE 1324 S KEDVALE AVE 801 S KARLOV AVE 1245 S KARLOV AVE 1245 S KARLOV AVE 1215 S LAWNDALE AVE 4000 W TAYLOR ST 1440 S DRAKE AVE 4136 W 16TH ST | Owned by City | RS-3 RT-4 RT-4 RT-4 RT-4 RT-4 RT-2 B3-2 RT-4 M1-2 RT-4 B3-2 RT-4 RT-4 RT-4 RT-4 RT-4 RT-4 RT-4 RT-4 | 24 WEST GARFIELD PARK 24 NORTH LAWNDALE 24 WEST GARFIELD PARK 24 NORTH LAWNDALE | Partially Verified Unverified Unverified Unverified Partially Verified Unverified Partially Verified Unverified Partially Verified Partially Verified Unverified Partially Verified Partially Verified Partially Verified Partially Verified Partially Verified Partially Verified | 2/8/1982 - 2/18/1986 - 6/8/1987 - 8/24/2004 - 10/14/1977 - 6/7/1979 - 1/6/1984 - 6/20/1978 - 9/4/1979 - 5/27/1981 - |
| 16-13-320-007-0000 16-23-106-020-0000 16-13-413-028-0000 16-23-306-008-0000 16-23-306-008-0000 16-23-306-015-0000 16-13-404-005-0000 16-13-404-005-0000 16-13-410-003-0000 16-15-416-022-0000 16-15-417-00000 16-15-417-00000 16-15-417-00000 16-15-417-0000000 16-15-417-000000 16-15-417-00000000000000000000000000000000000 | 1245 S MILLARD AVE 4042 W POLK ST 1623 S LAWNDALE AVE 1621 S TRUMBULL AVE 1649 S LAWNDALE AVE 1713 S CENTRAL PARK AVE 1601 S RIDGEWAY AVE 1315 W OGDEN AVE 1648 S DRAKE AVE 4228 W TAYLOR ST 1634 S LAWNDALE AVE 4114 W ROOSEVELT RD 1353 S KOMENSKY AVE 1603 S CENTRAL PARK AVE 4035 W FIFTH AVE 4035 W FIFTH AVE 4214 W FIFTH AVE 4314 S PULASKI RD 1618 S RIDGEWAY AVE 3501 W LEXINGTON ST 3956 W POLK ST 1449 S TRUMBULL AVE 3908 W GRENSHAW ST 4406 W 16TH ST 3517 W 12TH PL 1619 S HAMILIN AVE 801 S KARLOV AVE 1245 S KARLOV AVE 1245 S KARLOV AVE 1245 S KARLOV AVE 1245 S KARLOV AVE 4136 W 16TH AVE 4000 W TAYLOR ST 1440 S DRAKE AVE 4140 S DRAKE AVE 4136 W 16TH ST | Owned by City | RS-3 RT-4 RT-4 RT-4 RT-4 RT-4 RT-2 B3-2 RT-4 M1-2 RT-4 B3-2 RT-4 RT-4 RT-4 RT-4 RT-4 RT-4 RT-4 RT-4 | 24 WEST GARFIELD PARK 24 NORTH LAWNDALE 24 NORTH LAWNDALE 24 NORTH LAWNDALE 24 EAST GARFIELD PARK 24 NORTH LAWNDALE 24 WEST GARFIELD PARK 24 NORTH LAWNDALE 24 WEST GARFIELD PARK 24 NORTH LAWNDALE 24 WEST GARFIELD PARK 24 NORTH LAWNDALE 24 EAST GARFIELD PARK 24 NORTH LAWNDALE 24 PAST GARFIELD PARK 24 NORTH LAWNDALE | Partially Verified Unverified Unverified Partially Verified Partially Verified Unverified Partially Verified Unverified Partially Verified Unverified Partially Verified Unverified Unverified Unverified Unverified Partially Verified Unverified Partially Verified Unverified Partially Verified Unverified Partially Verified Unverified Unverified Unverified Unverified Unverified Unverified Unverified Unverified Unverified Partially Verified Partially Verified Partially Verified Partially Verified Partially Verified Partially Verified | 2/8/1982 - 2/18/1986 - 6/8/1987 - 8/24/2004 - 10/14/1977 - 6/7/1979 - 1/6/1984 - 6/20/1978 - 9/4/1979 - 5/27/1981 - |
| 16-13-320-007-0000 16-23-106-020-0000 16-23-306-020-0000 16-23-306-008-0000 16-23-306-015-0000 16-23-306-015-0000 16-23-305-041-0000 16-23-305-041-0000 16-23-305-041-0000 16-23-305-032-0000 16-15-416-022-0000 16-15-416-022-0000 16-15-427-036-0000 16-15-427-036-0000 16-15-427-036-0000 16-15-427-036-0000 16-15-427-036-0000 16-15-427-036-0000 16-15-427-036-0000 16-15-427-036-0000 16-15-427-036-0000 16-15-427-036-0000 16-15-427-036-0000 16-15-312-035-0000 16-15-312-035-0000 16-15-312-035-0000 16-23-304-027-0000 16-23-304-027-0000 16-23-304-006-0000 16-23-304-006-0000 16-23-304-006-0000 16-23-3105-009-0000 16-15-418-044-00000 16-23-212-034-00000 16-23-214-056-00000 16-23-214-056-00000 16-23-214-056-00000 16-23-214-056-00000 16-23-214-056-00000 16-23-214-056-00000 16-23-214-056-00000 16-23-214-056-00000 16-23-214-056-00000 16-23-214-056-00000 16-23-214-056-00000 16-23-214-056-00000 16-23-214-056-00000 16-23-214-056-00000 16-23-214-056-00000 16-23-214-056-00000 16-23-214-056-00000 16-23-214-056-00000 16-23-214-056-000000 16-23-214-056-0000000000000000000000000000000000 | 1245 S MILLARD AVE 4042 W POLK ST 1623 S LAWNDALE AVE 1621 S TRUMBULL AVE 1641 S TRUMBULL AVE 1649 S LAWNDALE AVE 1601 S RIDGEWAY AVE 1315 W OGDEN AVE 1664 S DRAKE AVE 4228 W TAYLOR ST 1634 S LAWNDALE AVE 4114 W ROOSEVELT RD 1353 S KOMENSKY AVE 1603 S CENTRAL PARK AVE 4035 W FIFTH AVE 1246 S KEELER AVE 4214 W FIFTH AVE 814 S PULASKI RD 1618 S RIDGEWAY AVE 3501 W LEXINGTON ST 3956 W POLK ST 1449 S TRUMBULL AVE 3908 W GRENSHAW ST 4406 W 16TH ST 517 W 12TH PL 1619 S HAMLIN AVE 1324 S KEDVALE AVE 801 S KARLOV AVE 1245 S KARLOV AVE 1255 S LAWNDALE AVE 4000 W TAYLOR ST 1440 S TRUMBULL AVE 4000 W TAYLOR ST 1440 S TRUMBUL AVE 4000 W TAYLOR ST 1440 S TRUMBUL AVE 4000 W TAYLOR ST 1440 S DRAKE AVE 4136 W 16TH ST 1353 S KEELER AVE 1243 S KEELER AVE | Owned by City | RS-3 RT-4 RT-4 RT-4 RT-4 RT-4 RT-4 RT-2 B3-2 RT-4 M1-2 RT-4 RT-4 RT-4 RT-4 RT-4 RT-4 B3-2 RT-4 RT-4 B3-2 RT-4 B3-2 RT-4 B3-2 RT-4 B3-2 RT-4 B3-1 RT-4 RT-4 RT-4 RT-4 RT-4 RT-4 RT-4 RT-4 | 24 WEST GARFIELD PARK 24 NORTH LAWNDALE 24 NORTH LAWNDALE 24 NORTH LAWNDALE 24 EAST GARFIELD PARK 24 NORTH LAWNDALE 24 WEST GARFIELD PARK 24 NORTH LAWNDALE 24 WEST GARFIELD PARK 24 NORTH LAWNDALE 24 WEST GARFIELD PARK 24 NORTH LAWNDALE 24 NORTH L | Partially Verified Partially Verified Partially Verified Partially Verified Unverified Partially Verified Partially Verified Partially Verified Partially Verified Unverified Unverified Partially Verified Partially Verified Partially Verified Unverified Unverified Unverified Partially Verified Partially Verified Partially Verified Unverified Unverified Unverified Unverified Unverified Unverified Partially Verified Partially Verified Unverified | 2/8/1982 - 2/18/1986 - 6/8/1987 - 8/24/2004 - 10/14/1977 - 6/7/1979 - 1/6/1984 - 6/20/1978 - 9/4/1979 - 5/27/1981 - 4/11/1972 - 10/18/1979 - 2/9/1977 - |
| 16-13-320-007-0000 16-23-106-020-0000 16-23-3106-020-0000 16-23-306-008-0000 16-23-306-008-0000 16-23-306-015-0000 16-23-306-015-0000 16-23-305-041-0000 16-23-305-041-0000 16-23-400-063-0000 16-15-416-022-0000 16-15-416-022-0000 16-15-417-010-0000 16-23-305-032-0000 16-15-412-010-0000 16-15-412-010-0000 16-15-412-010-0000 16-15-412-010-0000 16-15-412-010-0000 16-15-312-035-0000 16-15-414-047-0000 16-23-304-0000 16-15-312-035-0000 16-15-312-035-0000 16-15-414-047-0000 16-23-304-0000 16-23-310-0000 16-23-310-0000 16-23-310-0000 16-23-310-0000 16-23-310-0000 16-23-310-0000 16-23-211-010-0000 16-23-212-022-0000 16-23-212-022-0000 16-23-212-022-0000 16-23-212-022-0000 16-23-214-026-0000 16-22-212-022-0000 16-22-212-022-0000 16-22-212-022-0000 16-22-212-022-0000 16-22-212-022-0000 16-22-212-022-0000 16-22-212-022-0000 16-22-212-022-0000 16-22-212-022-0000 16-22-212-00000 16-22-212-00000 16-22-212-00000 | 1245 S MILLARD AVE 4042 W POLK ST 1623 S LAWNDALE AVE 1421 S TRUMBULL AVE 1649 S LAWNDALE AVE 135 S CONTRAL PARK AVE 1601 S RIDGEWAY AVE 3155 W OGDEN AVE 1355 W TANLOR ST 1634 S LAWNDALE AVE 4128 W TAYLOR ST 1634 S LAWNDALE AVE 4114 W ROOSEVELT RD 1333 S KOMENSKY AVE 1603 S CENTRAL PARK AVE 4035 W FIFTH AVE 1246 S KEELER AVE 4214 W FIFTH AVE 4706 W FIFTH AVE 814 S PULASKI RD 1618 S RIDGEWAY AVE 3501 W LEXINGTON ST 3956 W POLK ST 1449 S TRUMBULL AVE 3908 W GRENSHAW ST 4406 W 16TH ST 3517 W 12TH PL 1619 S HAMLIN AVE 1324 S KEDVALE AVE 801 S KARLOV AVE 1215 S LAWNDALE AVE 4000 W TAYLOR ST 1440 S DRAKE AVE 4136 W 16TH ST 1353 S KEELER AVE 4136 W 16TH ST 1353 S KEELER AVE 1222 S KEELER AVE 1222 S KEELER AVE 1232 S KEELER AVE 1232 S KEELER AVE 1233 W FLOURNOY ST 1317 S KARLOV AVE | Owned by City | RS-3 RT-4 RT-4 RT-4 RT-4 RT-4 RT-2 B3-2 RT-4 M1-2 RT-4 B3-2 RT-4 RT-4 RT-4 RT-4 RT-4 RT-4 RT-4 RT-4 | 24 WEST GARFIELD PARK 24 NORTH LAWNDALE 24 WEST GARFIELD PARK 24 NORTH LAWNDALE | Partially Verified Unverified Unverified Unverified Partially Verified Partially Verified Partially Verified Partially Verified Unverified Unverified Unverified Unverified Unverified Unverified Partially Verified Partially Verified Unverified Partially Verified Partially Verified Partially Verified Unverified Partially Verified | 2/8/1982 - 2/18/1986 - 6/8/1987 - 8/24/2004 - 10/14/1977 - 6/7/1979 - 1/6/1984 - 6/20/1978 - 9/4/1979 - 5/27/1981 - 4/11/1972 - 10/18/1979 - 2/9/1977 - |

| | | | | | | . / / |
|------------------------------------------|-------------------------------------------------|------------------------------------|--------------|----------------------------------------|------------------------------------------|-----------------------------------------|
| 16-23-110-028-0000 16-23-104-018-0000 | 1326 S INDEPENDENCE BLVD 3709 W ROOSEVELT RD | Owned by City - Owned by City - | RT-4 B3-2 | 24 NORTH LAWNDALE 24 NORTH LAWNDALE | Partially Verified Partially Verified | 1/14/1988 - 8/23/1977 - |
| 16-23-104-018-0000 | 1343 S KOMENSKY AVE | Owned by City - Owned by City - | RT-4 | 24 NORTH LAWNDALE | Partially Verified | 5/18/1972 - |
| 16-22-206-001-0000 | 4059 W ROOSEVELT RD | Owned by City - | C1-2 | 24 NORTH LAWNDALE | Unverified | |
| 16-23-403-027-0000 | 1612 S HOMAN AVE | Owned by City - | RT-4 | 24 NORTH LAWNDALE | Partially Verified | |
| 16-23-126-032-0000 | 1550 S RIDGEWAY AVE | Owned by City - | RT-4 | 24 NORTH LAWNDALE | Partially Verified | _ |
| 16-14-323-045-0000 | 3906 W GRENSHAW ST | Owned by City - | RT-4 | 24 NORTH LAWNDALE | Partially Verified | 12/23/1987 - |
| 16-14-328-005-0000 | 1147 S INDEPENDENCE BLVD | Owned by City - | RT-4 | 24 NORTH LAWNDALE | Partially Verified | 10/12/1982 - |
| 16-14-317-015-0000 | 3925 W ARTHINGTON ST | Owned by City - | RT-4 | 24 WEST GARFIELD PARK | Partially Verified | 3/1/1973 - |
| 16-15-412-002-0000 | 4061 W FIFTH AVE | Owned by City - | B1-1 | 24 WEST GARFIELD PARK | Partially Verified | 3/1/1973 - |
| 17-20-103-005-0000 | 1247 W ROOSEVELT RD | Owned by City - | PD 896 | 25 NEAR WEST SIDE | Unverified | |
| 17-30-120-027-0000 | 2590 S BLUE ISLAND AVE | Owned by City - | C1-3 | 25 LOWER WEST SIDE | Unverified | - |
| 17-21-336-010-0000 | 402 W CERMAK RD | Owned by City - | PMD 11 | 25 ARMOUR SQUARE | Unverified | |
| 17-20-324-027-0000 | 2002 S THROOP ST | Owned by City - | RT-4 | 25 LOWER WEST SIDE | Unverified | |
| 17-20-103-006-0000 | 1243 W ROOSEVELT RD | Owned by City - | PD 896 | 25 NEAR WEST SIDE | Unverified | - |
| 17-20-103-010-0000 | 1233 W ROOSEVELT RD | Owned by City - | PD 896 | 25 NEAR WEST SIDE | Unverified | - |
| 17-20-103-012-0000 | 1225 W ROOSEVELT RD | Owned by City - | PD 896 | 25 NEAR WEST SIDE | Unverified | - |
| 17-20-103-013-0000 | 1223 W ROOSEVELT RD | Owned by City - | PD 896 | 25 NEAR WEST SIDE | Unverified | - |
| 17-20-103-014-0000 | 1221 W ROOSEVELT RD | Owned by City - | PD 896 | 25 NEAR WEST SIDE | Unverified | |
| 17-19-414-050-0000 17-20-302-009-0000 | 1934 W CULLERTON ST | Owned by City Y | | 25 LOWER WEST SIDE | Partially Verified Partially Verified | - |
| 17-20-302-009-0000 | 1541 W 17TH ST 2120 S CANAL ST | Owned by City Y Owned by City - | PD 1208 | 25 LOWER WEST SIDE 25 ARMOUR SQUARE | Verified | 6/27/2005 - |
| 17-31-204-037-0000 | 3201 S WOOD ST | Owned by City - | M2-3 | 25 MCKINLEY PARK | Unverified | 0/2//2003 - |
| 17-21-309-016-0000 | 1616 S STEWART AVE | Owned by City - | PMD 11 | 25 NEAR WEST SIDE | Partially Verified | |
| 17-20-103-002-0000 | 1255 W ROOSEVELT RD | Owned by City - | PD 896 | 25 NEAR WEST SIDE | Unverified | _ |
| 17-20-313-001-0000 | 1803 S LOOMIS ST | Owned by City Y | C1-2 | 25 LOWER WEST SIDE | Partially Verified | _ |
| 17-28-104-016-0000 | 2218 S STEWART AVE | Owned by City - | RM-5 | 25 ARMOUR SQUARE | Unverified | |
| 17-21-317-029-0000 | 1903 S CANALPORT AVE | Owned by City - | C1-2 | 25 LOWER WEST SIDE | Unverified | _ |
| 17-21-336-023-0000 | 414 W CERMAK RD | Owned by City - | PMD 11 | 25 ARMOUR SQUARE | Unverified | _ |
| 17-20-103-001-0000 | 1257 W ROOSEVELT RD | Owned by City - | PD 896 | 25 NEAR WEST SIDE | Unverified | _ |
| 17-20-103-003-0000 | 1253 W ROOSEVELT RD | Owned by City - | PD 896 | 25 NEAR WEST SIDE | Unverified | _ |
| 17-20-313-003-0000 | 1809 S LOOMIS ST | Owned by City Y | C1-2 | 25 LOWER WEST SIDE | Partially Verified | |
| 17-30-120-025-0000 | 2594 S BLUE ISLAND AVE | Owned by City - | C1-3 | 25 LOWER WEST SIDE | Unverified | |
| 17-21-336-025-0000 | 412 W CERMAK RD | Owned by City - | PMD 11 | 25 ARMOUR SQUARE | Unverified | |
| 17-20-103-008-0000 | 1239 W ROOSEVELT RD | Owned by City - | PD 896 | 25 NEAR WEST SIDE | Unverified | |
| 17-30-120-028-0000 | 2588 S BLUE ISLAND AVE | Owned by City - | C1-3 | 25 LOWER WEST SIDE | Unverified | |
| 17-20-103-009-0000 | 1237 W ROOSEVELT RD | Owned by City - | PD 896 | 25 NEAR WEST SIDE | Unverified | |
| 17-20-103-007-0000 | 1241 W ROOSEVELT RD | Owned by City - | PD 896 | 25 NEAR WEST SIDE | Unverified | |
| 17-31-204-002-0000 | 3159 S WOOD ST | Owned by City - | M2-3 | 25 MCKINLEY PARK | Unverified | |
| 17-19-412-005-0000 | 1747 W 18TH PL | Owned by City - | RT-4 | 25 LOWER WEST SIDE | Unverified | |
| 17-20-103-011-0000 | 1231 W ROOSEVELT RD | Owned by City - | PD 896 | 25 NEAR WEST SIDE | Unverified | |
| 17-16-313-042-0000 | 848 S DESPLAINES ST | Owned by City - | DS-5 | 25 NEAR WEST SIDE | Unverified | |
| 17-29-308-007-0000 | 3031 S ASHLAND AVE | Owned by City - | PMD 11 | 25 LOWER WEST SIDE | Unverified | |
| 17-30-120-026-0000 | 2592 S BLUE ISLAND AVE | Owned by City - | C1-3 | 25 LOWER WEST SIDE | Unverified | - |
| 17-20-103-004-0000 | 1249 W ROOSEVELT RD | Owned by City - | PD 896 | 25 NEAR WEST SIDE | Partially Verified | |
| 17-20-124-021-0000 | 1412 S BLUE ISLAND AVE | Owned by City - | PD 896 | 25 NEAR WEST SIDE | Unverified | |
| 17-17-410-008-0000 | 1103 W VERNON PARK PL | Owned by City - | RT-4 | 25 NEAR WEST SIDE | Partially Verified | |
| 17-16-239-012-0000 | 520 S WELLS ST | Owned by City - | DX-12 | 25 LOOP | Unverified | |
| 17-20-124-020-0000 | 1249 S BLUE ISLAND AVE | Owned by City - | PD 188 | 25 NEAR WEST SIDE | Partially Verified | - |
| 17-16-239-014-0000 | 520 S WELLS ST | Owned by City - | DX-12 | 25 LOOP | Partially Verified | - |
| 17-16-239-015-0000 | 408 S WELLS ST | Owned by City - | DC-16 | 25 LOOP | Unverified | - |
| 17-16-239-013-0000 | 520 S WELLS ST | Owned by City - | DX-12 | 25 LOOP | Unverified | |
| 17-16-239-011-0000 | 520 S WELLS ST | Owned by City - | DX-12 | 25 LOOP | Partially Verified | |
| 17-30-126-001-0000 | 2423 S HOYNE AVE | Owned by City - | PMD 11 | 25 LOWER WEST SIDE | Partially Verified | |
| 17-17-418-012-0000 | 1079 W POLK ST | Owned by City - | RT-4 | 25 NEAR WEST SIDE | Partially Verified | |
| 13-35-231-025-0000 | 3502 W ARMITAGE AVE | Owned by City - | B3-1 | 26 LOGAN SQUARE | Unverified | |
| 16-02-129-003-0000 | 3732 W GRAND AVE | Owned by City - | C2-1 | 26 HUMBOLDT PARK | Unverified | |
| 16-01-402-011-0000 | 2537 W DIVISION ST 890 N SACRAMENTO BLVD | Owned by City - | B1-1 RS-3 | 26 WEST TOWN | Unverified Unverified | - |
| 16-01-318-009-0000 | | Owned by City - | RS-3 | 26 HUMBOLDT PARK | Verified | 12/5/1994 - |
| 16-02-210-012-0000 16-01-231-037-0000 | 3331 W LE MOYNE ST 2626 W DIVISION ST | Owned by City - Owned by City - | B1-1 | 26 HUMBOLDT PARK 26 WEST TOWN | Unverified | 12/5/1994 - |
| 16-02-408-033-0000 | 1142 N CHRISTIANA AVE | Owned by City - | RS-3 | 26 HUMBOLDT PARK | Unverified | |
| 16-01-402-017-0000 | 2521 W DIVISION ST | Owned by City - | B1-1 | 26 WEST TOWN | Unverified | _ |
| 16-01-413-041-0000 | 1024 N ROCKWELL ST | Owned by City - | RT-4 | 26 WEST TOWN | Verified | 9/27/1991 - |
| 16-03-220-037-0000 | 4306 W KAMERLING AVE | Owned by City - | RS-3 | 26 HUMBOLDT PARK | Unverified | |
| 16-02-408-034-0000 | 1138 N CHRISTIANA AVE | Owned by City - | RS-3 | 26 HUMBOLDT PARK | Unverified | |
| 16-01-402-018-0000 | 2519 W DIVISION ST | Owned by City - | B1-1 | 26 WEST TOWN | Unverified | |
| 17-07-113-010-0000 | 2341 W ERIE ST | Owned by City - | RS-3 | 26 WEST TOWN | Unverified | |
| 13-35-318-004-0000 | 1736 N RIDGEWAY AVE | Owned by City - | RS-3 | 26 HUMBOLDT PARK | Unverified | |
| 16-02-118-038-0000 | 3808 W GRAND AVE | Owned by City - | B3-1 | 26 HUMBOLDT PARK | Unverified | _ |
| 16-01-231-022-0000 | 1222 N ROCKWELL ST | Owned by City - | RS-3 | 26 WEST TOWN | Partially Verified | |
| 13-34-430-003-0000 | 1651 N KEYSTONE AVE | Owned by City - | RS-3 | 26 HUMBOLDT PARK | Unverified | |
| 16-02-105-008-0000 | 3724 W LE MOYNE ST | Owned by City - | RS-3 | 26 HUMBOLDT PARK | Partially Verified | |
| 13-35-320-048-0000 | 1702 N MONTICELLO AVE | Owned by City - | RS-3 | 26 HUMBOLDT PARK | Unverified | |
| 16-11-130-018-0000 | 409 N HAMLIN AVE | Owned by City - | RT-4 | 27 HUMBOLDT PARK | Unverified | |
| 16-11-211-005-0000 | 643 N TRUMBULL AVE | Owned by City - | RS-3 | 27 HUMBOLDT PARK | Unverified | |
| 16-11-214-004-0000 | 647 N SPAULDING AVE | Owned by City - | RS-3 | 27 HUMBOLDT PARK | Unverified | |
| 16-12-416-020-0000 | 2515 W LAKE ST | Owned by City - | PMD 4 | 27 NEAR WEST SIDE | Unverified | - |
| 16-11-210-004-0000 | 647 N ST LOUIS AVE | Owned by City - | RS-3 | 27 HUMBOLDT PARK | Unverified | |
| 16-11-211-023-0000 | 3416 W OHIO ST | Owned by City - | RS-3 | 27 HUMBOLDT PARK | Unverified | |
| 16-12-106-033-0000 | 3138 W FRANKLIN BLVD | Owned by City - | M1-2 | 27 HUMBOLDT PARK | Unverified | |
| 16-11-113-020-0000 | 625 N AVERS AVE | Owned by City - | RS-3 | 27 HUMBOLDT PARK | Unverified | - |
| 16-13-109-024-0000 | 2842 W WILCOX ST | Owned by City - | RT-4 | 27 EAST GARFIELD PARK | Unverified | - |
| 16-12-317-007-0000 | 3140 W MAYPOLE AVE | Owned by City - | C3-1 | 27 EAST GARFIELD PARK | Unverified | - |
| 16-12-317-014-0000 | 3119 W LAKE ST | Owned by City - | C3-1 | 27 EAST GARFIELD PARK | Unverified | |
| 16-02-321-013-0000 | 929 N HAMLIN AVE | Owned by City - | RS-3 | 27 HUMBOLDT PARK | Verified | 10/17/2014 - |
| 17-18-116-005-0000 | 2151 W ADAMS ST | Owned by City - | RM-5 RT-4 | 27 NEAR WEST SIDE | Unverified | 6/7/4004 |
| 16-11-116-005-0000 16-11-210-026-0000 | 645 N LAWNDALE AVE 640 N TRUMBULL AVE | Owned by City - Owned by City - | RI-4 RS-3 | 27 HUMBOLDT PARK 27 HUMBOLDT PARK | Verified Unverified | 6/7/1994 - |
| 16-11-210-026-0000 | 648 N RIDGEWAY AVE | Owned by City - | RS-3 RT-4 | 27 HUMBOLDT PARK 27 HUMBOLDT PARK | Unverified | - |
| 16-11-114-024-0000 | 435 N LAWNDALE AVE | Owned by City - | RT-4 | 27 HUMBOLDT PARK 27 HUMBOLDT PARK | Unverified | - |
| 16-11-132-010-0000 | 442 N LAWNDALE AVE | Owned by City - | RT-4 | 27 HUMBOLDT PARK 27 HUMBOLDT PARK | Verified | 6/6/2003 - |
| 16-11-131-034-0000 | 442 N LAWNDALE AVE 443 N LAWNDALE AVE | Owned by City - | RT-4 | 27 HUMBOLDT PARK 27 HUMBOLDT PARK | Partially Verified | 7/25/1980 - |
| 16-12-109-002-0000 | 3149 W FRANKLIN BLVD | Owned by City - | M1-2 | 27 HUMBOLDT PARK | Unverified | - 1/23/1300 |
| 16-11-121-037-0000 | 504 N HAMLIN AVE | Owned by City - | RT-4 | 27 HUMBOLDT PARK | Partially Verified | 5/11/1982 - |
| 16-11-123-029-0000 | 518 N LAWNDALE AVE | Owned by City - | RT-4 | 27 HUMBOLDT PARK | Partially Verified | 11/2/1985 - |
| 16-11-125-010-0000 | 533 N MONTICELLO AVE | Owned by City - | RM-5 | 27 HUMBOLDT PARK | Unverified | |
| 16-11-124-005-0000 | 3651 W OHIO ST | Owned by City - | RT-4 | 27 HUMBOLDT PARK | Unverified | - |
| 16-11-114-031-0000 | 632 N RIDGEWAY AVE | Owned by City - | RT-4 | 27 HUMBOLDT PARK | Partially Verified | 11/23/1981 - |
| 16-12-106-002-0000 | 543 N KEDZIE AVE | Owned by City - | B3-2 | 27 HUMBOLDT PARK | Unverified | |
| 16-11-113-024-0000 | 617 N AVERS AVE | Owned by City - | RS-3 | 27 HUMBOLDT PARK | Partially Verified | 6/12/1984 - |
| | | | | | | * * * * * * * * * * * * * * * * * * * * |

| 16-12-111-012-0000 | | | | | | |
|--------------------------------------------------------------------------------------------------------------------------------------------------------------------------------------------------------------------------------------------------------------------------------------------------------------------------------------------------------------------------------------------------------------------------------------------------------------------------------------------------------------------------------------------------------------------------------------------------------------------------------------------------------------------------------------------------------------------------------------------------------------------------------------------------------------------------------------------------------------------------------------------------------------------------------------------------------------|--------------------------------------------------------------------------------------------------------------------------------------------------------------------------------------------------------------------------------------------------------------------------------------------------------------------------------------------------------------------------------------------------------------------------------------------------------------------------------------------------------------------------------------------------------------------------------------------------------------------------------------------------------------------------------------------------------------------------------------------------------------------------------------------------------------------------------------|-----------------------------------------------------------------------------------------------------------------------------------------------------------------------------------------------------------------------------------------------------------------------------------------------------------------------------------------------------------------------------------------------------------------------------------------------------------------------------------------------------------------------------------------------------------------------------------------------------------------------------------------------------------------------------------------------------------------------------------------------------------------------------------------------------------------------------------------------------------------------------------------------------------------------------------------------|-------------------------------------------------------------------------------------------------------------------------------------------------------------------|--------------------------------------------------------------------------------------------------------------------------------------------------------------------------------------------------------------------------------------------------------------------------------------------------------------------------------------------------------------------------------------------------------------------------------------------------------------------------------------------------------------------------------------------------------------------------------------------------------------------------------------------------------------------------------------------------------------------------------------------------------------------------------------------------------------------------------------------------------------------------------------------------------------------------------------------------------------------------------------------------------------------------------------------------------------------------------------------------------------------------------------------------------------------------------------------------------------------------------------------------------------------------------------------------------------------------------------------------------------------------------------------------------------------------------------------------------------------------------------------------------------------------------------------------------------------------------------------------------------------------------------------------------------------------------------------------------------------------------------------------------------------------------------------------------------------------------------------------------------------------------------------------------------------------------------------------------------------------------------------------------------------------------------------------------------------------------------------------------------------------------|------------------------------------------------------------------------------------------------------------------------------------------------------------------------------------------------------------------------------------------------------------------------------------------------------------------------------------------------------------------------------------------------------------------------------------------------------------------------------------------------------------------------------------------------------------------------------------------------------------------------------------------------------------------------------------------------|---------------------------------------------------------------|
| | 426 N WHIPPLE ST | Owned by City - | C1-2 | 27 HUMBOLDT PARK | Unverified | - |
| 16-12-111-015-0000 | 426 N WHIPPLE ST | Owned by City - | C1-2 | 27 HUMBOLDT PARK | Unverified | = = |
| 17-18-102-050-0000 | 2127 W MADISON ST | Owned by City Y | B1-3 | 27 NEAR WEST SIDE | Partially Verified | |
| 17-17-102-019-0000 | 15 S LAFLIN ST | Owned by City Y | C2-2 | 27 NEAR WEST SIDE | Partially Verified | |
| 17-17-102-030-0000 | 1442 W MONROE ST | Owned by City Y | C2-2 | 27 NEAR WEST SIDE | Partially Verified | = = |
| 17-17-102-004-0000 | 1453 W MADISON ST | Owned by City Y | C2-2 | 27 NEAR WEST SIDE | Partially Verified | |
| 16-13-108-004-0000 | 2959 W FIFTH AVE | Owned by City - | C1-2 | 27 EAST GARFIELD PARK | Verified | 4/5/1972 - |
| 16-02-417-047-0000 | 900 N TRUMBULL AVE | Owned by City - | RS-3 | 27 HUMBOLDT PARK | Unverified | |
| 16-12-320-010-0000 | 3007 W LAKE ST | Owned by City - | M1-2 | 27 EAST GARFIELD PARK | Verified | 2/13/2001 - |
| 16-12-421-063-0000 | 2757 W WASHINGTON BLVD | Owned by City - | RT-4 | 27 EAST GARFIELD PARK | Verified | 3/4/1999 - |
| 16-12-323-022-0000 | 2824 W WASHINGTON BLVD | Owned by City - | RT-4 | 27 EAST GARFIELD PARK | Verified | 1/30/1975 - |
| 16-13-202-005-0000 | 2553 W MADISON ST | Owned by City - | C1-2 | 27 NEAR WEST SIDE | Unverified | - |
| 16-12-322-008-0000 | 2833 W LAKE ST | Owned by City - | M1-2 | 27 EAST GARFIELD PARK | Unverified | _ |
| 16-12-322-009-0000 | 123 N FRANCISCO AVE | Owned by City - | RT-4 | 27 EAST GARFIELD PARK | Unverified | |
| 16-12-419-010-0000 | 2557 W MAYPOLE AVE | Owned by City - | M1-1 | 27 NEAR WEST SIDE | Unverified | |
| 16-13-209-010-0000 | 2637 W WILCOX ST | Owned by City - | M1-2 | 27 EAST GARFIELD PARK | Unverified | |
| 16-13-209-017-0000 | 2515 W WILCOX ST | Owned by City - | RM-5 | 27 NEAR WEST SIDE | Unverified | |
| 16-12-312-018-0000 | 3126 W LAKE ST | Owned by City - | M1-3 | 27 EAST GARFIELD PARK | Unverified | |
| 16-12-416-033-0000 | 2552 W MAYPOLE AVE | Owned by City - | PMD 4 | 27 NEAR WEST SIDE | Unverified | |
| 16-12-416-005-0000 | 2561 W LAKE ST | Owned by City - | PMD 4 | 27 NEAR WEST SIDE | Unverified | |
| | 2503 W LAKE ST | Owned by City - | PMD 4 | 27 NEAR WEST SIDE | Unverified | |
| 16-12-416-024-0000 | | | | | | - |
| 16-12-416-039-0000 | 2532 W MAYPOLE AVE 2731 W LAKE ST | Owned by City - | PMD 4 | 27 NEAR WEST SIDE | Unverified | - |
| 16-12-415-010-0000 16-13-216-005-0000 | 2749 W JACKSON BLVD | Owned by City - Owned by City - | M1-2 RT-4 | 27 EAST GARFIELD PARK 27 EAST GARFIELD PARK | Unverified Partially Verified | 8/6/1980 - |
| | | | | | | |
| 16-12-106-035-0000 | 3134 W FRANKLIN BLVD | Owned by city | M1-2 | 27 HUMBOLDT PARK | Partially Verified | 7/20/1982 - |
| 16-11-122-025-0000 | 550 N RIDGEWAY AVE | Owned by City - | RT-4 | 27 HUMBOLDT PARK | Partially Verified | 9/26/1973 - |
| 16-11-115-004-0000 | 631 N RIDGEWAY AVE | Owned by City - | RT-4 | 27 HUMBOLDT PARK | Verified | 10/17/1973 - |
| 16-13-201-001-0000 | 2671 W MADISON ST | Owned by City - | RM-5 | 27 EAST GARFIELD PARK | Partially Verified | 10/22/1998 - |
| 16-11-227-008-0000 | 3401 W FRANKLIN BLVD | Owned by City - | RM-5 | 27 HUMBOLDT PARK | Unverified | - |
| 16-13-209-037-0000 | 2612 W ADAMS ST | Owned by City - | PD 843 | 27 EAST GARFIELD PARK | Unverified | - |
| 16-11-203-008-0000 | 729 N TRUMBULL AVE | Owned by City - | RS-3 | 27 HUMBOLDT PARK | Unverified | - |
| 16-12-416-007-0000 | 2557 W LAKE ST | Owned by City - | PMD 4 | 27 NEAR WEST SIDE | Unverified | - |
| 16-12-416-013-0000 | 2539 W LAKE ST | Owned by City - | PMD 4 | 27 NEAR WEST SIDE | Unverified | - |
| 16-12-416-017-0000 | 2521 W LAKE ST | Owned by City - | PMD 4 | 27 NEAR WEST SIDE | Unverified | - |
| 16-11-207-012-0000 | 718 N KEDZIE AVE | Owned by City Y | RS-3 | 27 HUMBOLDT PARK | Unverified | - |
| 17-07-327-009-0000 | 2023 W WASHINGTON BLVD | Owned by City - | RT-4 | 27 NEAR WEST SIDE | Verified | 7/11/2001 - |
| 17-18-113-029-0000 | 208 S OAKLEY BLVD | Owned by City - | RM-5 | 27 NEAR WEST SIDE | Verified | 6/15/1989 - |
| 16-12-317-004-0000 | 127 N KEDZIE AVE | Owned by City - | C3-1 | 27 EAST GARFIELD PARK | Unverified | |
| 16-11-210-028-0000 | 636 N TRUMBULL AVE | Owned by City - | RS-3 | 27 HUMBOLDT PARK | Unverified | |
| 16-11-116-006-0000 | 643 N LAWNDALE AVE | Owned by City - | RT-4 | 27 HUMBOLDT PARK | Unverified | - |
| 16-11-124-025-0000 | 503 N LAWNDALE AVE | Owned by City - | RT-4 | 27 HUMBOLDT PARK | Unverified | - |
| 16-11-124-024-0000 | 507 N LAWNDALE AVE | Owned by City - | RT-4 | 27 HUMBOLDT PARK | Unverified | _ |
| 16-11-105-004-0000 | 3717 W CHICAGO AVE | Owned by City - | B3-2 | 27 HUMBOLDT PARK | Unverified | _ |
| 16-11-213-014-0000 | 625 N CHRISTIANA AVE | Owned by City - | RS-3 | 27 HUMBOLDT PARK | Unverified | _ |
| 16-11-116-020-0000 | 3654 W OHIO ST | Owned by City - | RT-4 | 27 HUMBOLDT PARK | Unverified | _ |
| 16-11-116-016-0000 | 613 N LAWNDALE AVE | Owned by City - | RT-4 | 27 HUMBOLDT PARK | Unverified | |
| 16-11-115-005-0000 | 629 N RIDGEWAY AVE | Owned by City - | RT-4 | 27 HUMBOLDT PARK | Unverified | |
| 16-12-111-013-0000 | 426 N WHIPPLE ST | Owned by City - | C1-2 | 27 HUMBOLDT PARK | Unverified | |
| 16-12-111-016-0000 | 426 N WHIPPLE ST | Owned by City - | C1-2 | 27 HUMBOLDT PARK | Unverified | |
| 16-12-306-023-0000 | 318 N FRANCISCO AVE | Owned by City - | PMD 4 | 27 EAST GARFIELD PARK | Unverified | |
| 17-07-329-038-0000 | 2214 W MADISON ST | | B1-3 | 27 NEAR WEST SIDE | Partially Verified | |
| | | | | | | - |
| 17-07-327-048-0000 | 49 N HOYNE AVE | Owned by City Y | B3-1 | 27 NEAR WEST SIDE | Partially Verified | - |
| 17-17-102-003-0000 | 1449 W MADISON ST | Owned by City Y | C2-2 | 27 NEAR WEST SIDE | Partially Verified | |
| 17-18-103-024-0000 | 9 S HOYNE AVE | Owned by City - | B1-3 | 27 NEAR WEST SIDE | Verified | 11/20/1989 - |
| 17-05-313-016-0000 | 1247 W CORTEZ ST | Owned by City - | PMD 2 | 27 WEST TOWN | Unverified | - |
| 17-04-415-015-0000 | 1044 N ORLEANS ST | Owned by City Y | RT-4 | 27 NEAR NORTH SIDE | Partially Verified | = = |
| 16-02-403-001-0000 | 3523 W GRAND AVE | Owned by City - | B3-1 | 27 HUMBOLDT PARK | Unverified | - |
| 17-18-113-069-0000 | 2332 W JACKSON BLVD | Owned by City - | RM-5 | 27 NEAR WEST SIDE | Verified | 6/15/1992 - |
| 16-13-201-005-0000 | 2643 W MADISON ST | Owned by City - | RM-5 | 27 EAST GARFIELD PARK | Unverified | = = |
| 16-13-201-007-0000 | 2617 W MADISON ST | Owned by City - | RM-5 | 27 EAST GARFIELD PARK | Unverified | = = |
| 16-12-426-028-0000 | 2632 W MADISON ST | Owned by City - | C2-2 | 27 EAST GARFIELD PARK | Unverified | = = |
| 16-13-103-038-0000 | 2916 W FIFTH AVE | Owned by City - | C1-2 | 27 EAST GARFIELD PARK | Unverified | - |
| 17-17-107-027-0000 | 1434 W ADAMS ST | Owned by City - | PD 103 | 27 NEAR WEST SIDE | Unverified | = = |
| 16-13-201-018-0000 | 2616 W MONROE ST | Owned by City - | RM-5 | 27 EAST GARFIELD PARK | Unverified | |
| 16-12-322-004-0000 | 2849 W LAKE ST | Owned by City - | | | | - |
| 16-13-105-004-0000 | | Owned by City | M1-2 | 27 EAST GARFIELD PARK | Unverified | |
| | 2847 W MADISON ST | Owned by City - | M1-2 C1-2 | | Unverified | |
| 17-07-319-017-0000 | | | | 27 EAST GARFIELD PARK | | |
| | 2847 W MADISON ST | Owned by City - | C1-2 | 27 EAST GARFIELD PARK 27 EAST GARFIELD PARK | Unverified | |
| 17-07-319-017-0000 | 2847 W MADISON ST 2001 W LAKE ST | Owned by City - Owned by City - | C1-2 C1-2 | 27 EAST GARFIELD PARK 27 EAST GARFIELD PARK 27 NEAR WEST SIDE | Unverified Unverified | |
| 17-07-319-017-0000 16-12-427-028-0000 | 2847 W MADISON ST 2001 W LAKE ST 2618 W MADISON ST | Owned by City - Owned by City - Owned by City - | C1-2 C1-2 C2-2 | 27 EAST GARFIELD PARK 27 EAST GARFIELD PARK 27 NEAR WEST SIDE 27 NEAR WEST SIDE | Unverified Unverified Unverified Unverified Unverified | |
| 17-07-319-017-0000 16-12-427-028-0000 16-12-427-054-0000 | 2847 W MADISON ST 2001 W LAKE ST 2618 W MADISON ST 22 N CAMPBELL AVE | Owned by City - Owned by City - Owned by City - Owned by City - | C1-2 C1-2 C2-2 M1-1 | 27 EAST GARFIELD PARK 27 EAST GARFIELD PARK 27 NEAR WEST SIDE 27 NEAR WEST SIDE 27 NEAR WEST SIDE | Unverified Unverified Unverified Unverified | |
| 17-07-319-017-0000 16-12-427-028-0000 16-12-427-054-0000 16-12-427-062-0000 | 2847 W MADISON ST 2001 W LAKE ST 2618 W MADISON ST 22 N CAMPBELL AVE 2547 W WARREN BLVD | Owned by City - | C1-2 C1-2 C2-2 M1-1 RT-4 | 27 EAST GARFIELD PARK 27 EAST GARFIELD PARK 27 NEAR WEST SIDE 27 EAST GARFIELD PARK 27 EAST GARFIELD PARK | Unverified Unverified Unverified Unverified Unverified | |
| 17-07-319-017-0000 16-12-427-028-0000 16-12-427-054-0000 16-12-427-062-0000 16-13-205-027-0000 | 2847 W MADISON ST 2001 W LAKE ST 2618 W MADISON ST 22 N CAMPBELL AVE 2547 W WARREN BLVD 2634 W WILCOX ST 2654 W ADAMS ST 139 N MOZART ST | Owned by City | C1-2 C1-2 C2-2 M1-1 RT-4 M1-2 M1-2 M1-2 | 27 EAST GARFIELD PARK 27 EAST GARFIELD PARK 27 NEAR WEST SIDE 27 EAST GARFIELD PARK | Unverified Unverified Unverified Unverified Unverified Unverified Unverified Unverified | |
| 17-07-319-017-0000 16-12-427-028-0000 16-12-427-054-0000 16-12-427-062-0000 16-13-205-027-0000 16-13-209-021-0000 | 2847 W MADISON ST 2001 W LAKE ST 2618 W MADISON ST 22 N CAMPBELL AVE 2547 W WARREN BLVD 2634 W WILCOX ST 2654 W ADAMS ST | Owned by City - | C1-2 C1-2 C2-2 M1-1 RT-4 M1-2 M1-2 | 27 EAST GARFIELD PARK 27 EAST GARFIELD PARK 27 NEAR WEST SIDE 27 EAST GARFIELD PARK 27 EAST GARFIELD PARK | Unverified Unverified Unverified Unverified Unverified Unverified Unverified | |
| 12-07-319-017-0000 16-12-427-028-0000 16-12-427-054-0000 16-12-427-062-0000 16-13-205-027-0000 16-13-205-027-0000 16-12-323-001-0000 16-12-323-005-0000 16-12-312-019-0000 | 2847 W MADISON ST 2001 W LAKE ST 2618 W MADISON ST 22 N CAMPBELL AVE 2547 W WARREN BLVD 2634 W WILCON ST 2654 W ADLAMS ST 139 N MOZART ST 131 N MOZART ST 3124 W LAKE ST | Owned by City - | C1-2 C1-2 C2-2 M1-1 RT-4 M1-2 M1-2 M1-2 M1-2 RT-4 | 27 EAST GARFIELD PARK 27 EAST GARFIELD PARK 27 NEAR WEST SIDE 27 EAST GARFIELD PARK | Unverified | |
| 17-07-319-017-0000 16-12-427-028-0000 16-12-427-054-0000 16-12-427-062-0000 16-13-205-027-0000 16-13-209-021-0000 16-12-323-001-0000 16-12-323-001-0000 | 2847 W MADISON ST 2001 W LAKE ST 2618 W MADISON ST 22 N CAMPBELL AVE 2547 W WARREN BLVD 2634 W WILCOX ST 2654 W ADAMS ST 139 N MOZART ST 131 N MOZART ST | Owned by City - | C1-2 C1-2 C2-2 M1-1 RT-4 M1-2 M1-2 M1-2 M1-2 | 27 EAST GARFIELD PARK 27 EAST GARFIELD PARK 27 NEAR WEST SIDE 27 NEAR WEST SIDE 27 NEAR WEST SIDE 27 NEAR WEST SIDE 27 EAST GARFIELD PARK | Unverified | |
| 12-07-319-017-0000 16-12-427-028-0000 16-12-427-054-0000 16-12-427-062-0000 16-13-205-027-0000 16-13-205-027-0000 16-12-323-001-0000 16-12-323-005-0000 16-12-312-019-0000 | 2847 W MADISON ST 2001 W LAKE ST 2618 W MADISON ST 22 N CAMPBELL AVE 2547 W WARREN BLVD 2634 W WILCON ST 2654 W ADAMS ST 139 N MOZART ST 131 N MOZART ST 3124 W LAKE ST | Owned by City - | C1-2 C1-2 C2-2 M1-1 RT-4 M1-2 M1-2 M1-2 M1-2 RT-4 | 27 EAST GARFIELD PARK 27 EAST GARFIELD PARK 27 NEAR WEST SIDE 27 EAST GARFIELD PARK | Unverified | |
| 17-07-319-017-0000 16-12-427-028-0000 16-12-427-054-0000 16-13-205-027-0000 16-13-205-027-0000 16-13-230-021-0000 16-12-323-001-0000 16-12-323-005-0000 16-12-312-036-0000 16-12-312-036-0000 | 2847 W MADISON ST 2001 W LAKE ST 2618 W MADISON ST 22 N CAMPBELL AVE 2547 W WARREN BLVD 2634 W WILCOX ST 2654 W ADAMS ST 139 N MOZART ST 131 N MOZART ST 3124 W LAKE ST 218 N ALBANY AVE | Owned by City | C1-2 C1-2 C2-2 M1-1 RT-4 M1-2 M1-2 M1-2 RT-4 RT-4 | 27 EAST GARFIELD PARK 27 EAST GARFIELD PARK 27 NEAR WEST SIDE 27 NEAR WEST SIDE 27 NEAR WEST SIDE 27 NEAR WEST SIDE 27 EAST GARFIELD PARK | Unverified | |
| 17-07-319-017-0000 16-12-427-028-0000 16-12-427-024-0000 16-13-205-027-0000 16-13-205-027-0000 16-13-235-001-0000 16-12-323-001-0000 16-12-312-019-0000 16-12-312-019-0000 16-13-138-012-0000 | 2847 W MADISON ST 2001 W LAKE ST 2618 W MADISON ST 22 N CAMPBELL AVE 2547 W WARREN BLVD 2634 W WILCOX ST 2654 W ADAMS ST 139 N MOZART ST 131 N MOZART ST 3124 W LAKE ST 218 N ALBANY AVE 2939 W FIFTH AVE | Owned by City - | C1-2 C1-2 C2-2 M1-1 RT-4 M1-2 M1-2 M1-2 M1-2 RT-4 RT-4 | 27 EAST GARFIELD PARK 27 EAST GARFIELD PARK 27 NEAR WEST SIDE 27 EAST GARFIELD PARK | Unverified | |
| 12-07-319-017-0000 16-12-427-028-0000 16-12-427-054-0000 16-12-427-062-0000 16-13-205-027-0000 16-13-329-021-0000 16-12-323-001-0000 16-12-312-019-0000 16-12-312-019-0000 16-13-312-019-0000 16-13-3108-012-0000 16-13-3108-012-0000 | 2847 W MADISON ST 2001 W LAKE ST 2618 W MADISON ST 22 N CAMPBELL AVE 2547 W WARREN BLVD 2634 W WILCON ST 2654 W ADAMS ST 139 N MOZART ST 131 N MOZART ST 3124 W LAKE ST 218 N ALBANY AVE 2393 W FIFTH AVE 2534 W WASHINGTON BLVD | Owned by City - | C1-2 C1-2 C2-2 M1-1 RT-4 M1-2 M1-2 M1-2 RT-4 RT-4 C1-2 M1-1 | 27 EAST GARFIELD PARK 27 EAST GARRIELD PARK 27 NEAR WEST SIDE 27 EAST GARFIELD PARK 27 NEAR WEST SIDE | Unverified | |
| 17-07-319-017-0000 16-12-427-028-0000 16-12-427-054-0000 16-13-205-027-0000 16-13-205-027-0000 16-13-233-001-0000 16-12-323-005-0000 16-12-312-036-0000 16-13-108-012-0000 16-13-108-012-0000 16-13-1108-012-0000 16-13-116-008-0000 | 2847 W MADISON ST 2001 W LAKE ST 2618 W MADISON ST 22 N CAMPBELL AVE 2547 W WARREN BLVD 2634 W WILCOX ST 2654 W ADAMS ST 139 N MOZART ST 131 N MOZART ST 3124 W LAKE ST 218 N ALBANY AVE 2939 W FIFTH AVE 2534 W WASHINGTON BLVD 2943 W ADAMS ST | Owned by City | C1-2 C1-2 C2-2 M1-1 RT-4 M1-2 M1-2 M1-2 RT-4 RT-4 C1-2 M1-1 RT-4 | 27 EAST GARFIELD PARK 27 EAST GARRIELD PARK 27 NEAR WEST SIDE 27 EAST GARFIELD PARK 27 NEAR WEST SIDE 27 EAST GARFIELD PARK | Unverified | |
| 17-07-319-017-0000 16-12-427-028-0000 16-12-427-054-0000 16-13-205-027-0000 16-13-205-027-0000 16-13-325-001-0000 16-12-323-001-0000 16-12-312-019-0000 16-12-312-019-0000 16-12-312-036-0000 16-13-108-012-0000 16-13-108-012-0000 16-13-108-012-0000 16-13-108-01000000000000000000000000000000 | 2847 W MADISON ST 2001 W LAKE ST 2618 W MADISON ST 22 N CAMPBELL AVE 2547 W WARREN BLVD 2634 W WILCOX ST 2654 W ADAMS ST 139 N MOZART ST 131 N MOZART ST 3124 W LAKE ST 218 N ALBANY AVE 2534 W FIFTH AVE 2534 W WASHINGTON BLVD 2943 W ADAMS ST 2536 W MAYPOLE AVE | Owned by City - | C1-2 C1-2 C1-2 C1-2 M1-1 RT-4 M1-2 M1-2 M1-2 M1-2 RT-4 RT-4 C1-2 M1-1 RT-4 PMD 4 | 27 EAST GARFIELD PARK 27 EAST GARFIELD PARK 27 NEAR WEST SIDE 27 EAST GARFIELD PARK 27 NEAR WEST SIDE 27 EAST GARFIELD PARK 27 NEAR WEST SIDE | Unverified | |
| 12-07-319-017-0000 16-12-427-028-0000 16-12-427-054-0000 16-12-427-062-0000 16-13-205-027-0000 16-13-205-027-0000 16-12-323-001-0000 16-12-312-019-0000 16-12-312-019-0000 16-12-312-019-0000 16-13-316-0000 16-13-316-0000 16-13-316-008-0000 16-13-316-008-0000 16-13-316-008-0000 16-12-310-00000 16-12-310-00000 16-12-310-00000000000000000000000000000000 | 2847 W MADISON ST 2001 W LAKE ST 2618 W MADISON ST 22 N CAMPBELL AVE 2547 W WARREN BLVD 2634 W WILCON ST 2654 W ADAMS ST 139 N MOZART ST 131 N MOZART ST 131 N AUGART ST 218 N ALBANY AVE 2939 W FIFTH AVE 2534 W WASHINGTON BLVD 2943 W ADAMS ST 2536 W MAYPOLE AVE 2934 W MADISON ST | Owned by City - | C1-2 C1-2 C2-2 M1-1 RT-4 M1-2 M1-2 M1-2 RT-4 RT-4 C1-2 M1-1 RT-4 PMD 4 | 27 EAST GARFIELD PARK 27 EAST GARRIELD PARK 27 NEAR WEST SIDE 27 EAST GARRIELD PARK 27 NEAR WEST SIDE 27 EAST GARRIELD PARK 28 NEAR WEST SIDE 27 EAST GARRIELD PARK 28 NEAR WEST SIDE 27 EAST GARRIELD PARK | Unverified | 2/18/1986 |
| 17-07-319-017-0000 16-12-427-028-0000 16-12-427-054-0000 16-13-205-027-0000 16-13-205-027-0000 16-13-235-001-0000 16-12-323-001-0000 16-12-323-005-0000 16-12-312-019-0000 16-13-312-036-0000 16-13-3108-012-0000 16-13-316-008-0000 16-12-416-038-0000 16-12-330-035-0000 16-12-330-035-0000 16-12-416-038-0000 16-12-416-038-0000 16-12-416-038-0000 16-12-416-010-0000 | 2847 W MADISON ST 2001 W LAKE ST 2618 W MADISON ST 22 N CAMPBELL AVE 2547 W WARREN BLVD 2634 W WILCOX ST 2654 W ADAMS ST 139 N MOZART ST 131 N MOZART ST 3124 W LAKE ST 218 N ALBANY AVE 2534 W WASHINGTON BLVD 2943 W ADAMS ST 2536 W MAYPOLE AVE 2939 W MADISON ST 2932 W MADISON ST 2932 W MADISON ST 2536 W LAKE ST | Owned by City - | C1-2 C1-2 C2-2 M1-1 RT-4 M1-2 M1-2 M1-2 RT-4 RT-4 RT-4 C1-2 M1-1 RT-4 PMD 4 C1-2 C1-2 | 27 EAST GARFIELD PARK 27 EAST GARRIELD PARK 27 NEAR WEST SIDE 27 EAST GARFIELD PARK 27 NEAR WEST SIDE 27 EAST GARFIELD PARK 27 NEAR GARFIELD PARK 27 EAST GARFIELD PARK | Unverified | |
| 17-07-319-017-0000 16-12-427-028-0000 16-12-427-054-0000 16-13-209-027-0000 16-13-209-027-0000 16-13-239-021-0000 16-12-323-005-0000 16-12-332-005-0000 16-12-312-036-0000 16-13-108-012-0000 16-13-116-008-0000 16-13-116-008-0000 16-13-310-35-0000 16-13-310-35-0000 16-12-313-035-0000 | 2847 W MADISON ST 2001 W LAKE ST 2618 W MADISON ST 22 N CAMPBELL AVE 2547 W WARREN BLVD 2634 W WILCOX ST 2654 W ADAMS ST 139 N MOZART ST 131 N MOZART ST 131 N MOZART ST 218 N ALBANY AVE 2939 W FIFTH AVE 2534 W WASHINGTON BLVD 2943 W ADAMS ST 2536 W MAYPOLE AVE 2934 W MADISON ST 2932 W MADISON ST | Owned by City - | C1-2 C1-2 C2-2 M1-1 RT-4 M1-2 M1-2 M1-2 RT-4 RT-4 C1-2 M1-1 RT-4 C1-2 C1-2 C1-2 PMD 4 | 27 EAST GARFIELD PARK 27 EAST GARFIELD PARK 27 NEAR WEST SIDE 27 EAST GARFIELD PARK 27 NEAR WEST SIDE 27 EAST GARFIELD PARK 27 NEAR WEST SIDE 27 EAST GARFIELD PARK 27 NEAR WEST SIDE 27 EAST GARFIELD PARK 27 NEAR WEST SIDE | Unverified | |
| 12-07-319-017-0000 16-12-427-028-0000 16-12-427-054-0000 16-12-427-062-0000 16-13-205-027-0000 16-13-205-027-0000 16-13-233-001-0000 16-12-312-019-0000 16-12-312-019-0000 16-13-316-008-0000 16-13-316-008-0000 16-13-316-008-0000 16-12-330-035-0000 16-12-330-035-0000 16-12-330-035-0000 16-12-330-035-0000 16-12-330-035-0000 16-12-330-035-0000 16-13-216-008-0000 | 2847 W MADISON ST 2001 W LAKE ST 2618 W MADISON ST 22 N CAMPBELL AVE 2547 W WARREN BLVD 2634 W WILCON ST 2654 W ADAMS ST 139 N MOZART ST 131 N MOZART ST 131 N MOZART ST 218 N ALBANY AVE 2939 W FIFTH AVE 2534 W WASHINGTON BLVD 2943 W ADAMS ST 2536 W MAYPOLE AVE 2934 W MADISON ST 2932 W MADISON ST 2549 W LAKE ST 2541 W JACKSON BLVD | Owned by City - | C1-2 C1-2 C2-2 M1-1 RT-4 M1-2 M1-2 M1-2 RT-4 RT-4 C1-2 M1-1 RT-4 PMD 4 C1-2 C1-2 PMD 4 RT-4 | 27 EAST GARFIELD PARK 27 EAST GARRIELD PARK 27 NEAR WEST SIDE 27 EAST GARFIELD PARK 27 NEAR WEST SIDE 27 EAST GARFIELD PARK 27 NEAR WEST SIDE 27 EAST GARFIELD PARK 28 NEAR WEST SIDE 29 EAST GARFIELD PARK 27 EAST GARFIELD PARK 28 NEAR WEST SIDE 29 EAST GARFIELD PARK 27 EAST GARFIELD PARK 28 EAST GARFIELD PARK 29 EAST GARFIELD PARK 21 EAST GARFIELD PARK 21 EAST GARFIELD PARK 22 EAST GARFIELD PARK 23 EAST GARFIELD PARK 24 EAST GARFIELD PARK 25 EAST GARFIELD PARK 26 EAST GARFIELD PARK 27 EAST GARFIELD PARK 28 EAST GARFIELD PARK 29 EAST GARFIELD PARK 21 EAST GARFIELD PARK 21 EAST GARFIELD PARK 21 EAST GARFIELD PARK 22 EAST GARFIELD PARK 23 EAST GARFIELD PARK 24 EAST GARFIELD PARK 25 EAST GARFIELD PARK 26 EAST GARFIELD PARK 27 EAST GARFIELD PARK 27 EAST GARFIELD PARK 28 EAST GARFIELD PARK 29 EAST GARFIELD PARK | Unverified | |
| 12-07-319-017-0000 16-12-427-028-0000 16-12-427-054-0000 16-12-427-062-0000 16-13-205-027-0000 16-13-205-027-0000 16-13-330-0000 16-12-332-001-0000 16-12-312-019-0000 16-12-312-019-0000 16-12-312-019-0000 16-13-116-008-0000 16-12-316-038-0000 16-12-316-038-0000 16-12-316-038-0000 16-12-316-038-0000 16-12-310-038-0000 16-12-310-038-0000 16-12-310-038-0000 16-12-310-038-0000 16-12-316-038-0000 16-13-216-038-0000 16-13-216-038-0000 16-13-316-038-0000 16-13-316-038-0000 | 2847 W MADISON ST 2001 W LAKE ST 2618 W MADISON ST 22 N CAMPBELL AVE 2547 W WARREN BLVD 2634 W WILCON ST 2654 W ADAMS ST 139 N MOZART ST 131 N MOZART ST 131 N MOZART ST 2124 W LAKE ST 218 N ALBANY AVE 2534 W WASHINGTON BLVD 2543 W WASHINGTON BLVD 2943 W ADAMS ST 2536 W MAYPOLE AVE 2934 W MADISON ST 2536 W LAKE ST 2741 W JACKSON BLVD 2737 W JACKSON BLVD 2737 W JACKSON BLVD | Owned by City | C1-2 C1-2 C2-2 M1-1 RT-4 M1-2 M1-2 M1-2 M1-2 RT-4 C1-2 M1-1 RT-4 PMD 4 C1-2 PMD 4 RT-4 RT-4 RT-4 RT-4 RT-4 RT-4 RT-4 RT- | 27 EAST GARFIELD PARK 27 EAST GARRIELD PARK 27 NEAR WEST SIDE 27 EAST GARFIELD PARK 27 EAST GARFIELD PARK 27 EAST GARFIELD PARK 27 EAST GARFIELD PARK 28 EAST GARFIELD PARK 27 EAST GARFIELD PARK 27 EAST GARFIELD PARK 27 EAST GARFIELD PARK 28 NEAR WEST SIDE 29 EAST GARFIELD PARK 27 NEAR WEST SIDE 27 EAST GARFIELD PARK 27 NEAR WEST SIDE 27 EAST GARFIELD PARK 27 NEAR WEST SIDE 28 EAST GARFIELD PARK 27 NEAR WEST SIDE 27 EAST GARFIELD PARK 27 EAST GARFIELD PARK 27 NEAR WEST SIDE 27 EAST GARFIELD PARK 27 NEAR WEST SIDE 27 EAST GARFIELD PARK 27 NEAR WEST SIDE 28 EAST GARFIELD PARK 27 NEAR FAIFELD PARK 27 NEAR WEST SIDE 28 EAST GARFIELD PARK 27 NEAR GARFIELD PARK 27 EAST GARFIELD PARK | Unverified Verified Partially Verified Verified Verified | |
| 12-07-319-017-0000 16-12-427-028-0000 16-12-427-054-0000 16-12-427-062-0000 16-13-205-027-0000 16-13-205-027-0000 16-13-330-0010000 16-12-332-001-0000 16-12-312-019-0000 16-12-312-019-0000 16-13-316-008-0000 16-13-316-008-0000 16-12-330-035-0000 16-12-330-035-0000 16-12-330-035-0000 16-13-316-008-0000 16-13-316-008-0000 16-13-316-008-0000 16-13-316-008-0000 16-13-316-008-0000 16-13-316-008-0000 16-13-316-008-0000 16-13-316-008-0000 16-13-316-008-0000 16-13-116-008-0000 | 2847 W MADISON ST 2001 W LAKE ST 2618 W MADISON ST 22 N CAMPBELL AVE 2547 W WARREN BLVD 2634 W WILCON ST 2654 W ADAMS ST 139 N MOZART ST 131 N MOZART ST 131 N MOZART ST 218 N ALBANY AVE 2934 W IFITH AVE 2534 W WASHINGTON BLVD 2943 W ADAMS ST 2536 W MAPPOLE AVE 2934 W MADISON ST 2932 W MADISON ST 2932 W MADISON ST 2932 W MADISON ST 2741 W JACKSON BLVD 2737 W JACKSON BLVD 2737 W JACKSON BLVD 3128 W WALNUT ST 639 N TRUMBULL AVE | Owned by City - | C1-2 C1-2 C2-2 M1-1 RT-4 M1-2 M1-2 M1-2 RT-4 RT-4 RT-4 C1-2 M1-1 RT-4 PMD 4 C1-2 C1-2 PMD 4 RT-4 RT-4 RT-4 RT-4 RT-4 RT-4 RT-4 RT- | 27 EAST GARFIELD PARK 27 EAST GARFIELD PARK 27 NEAR WEST SIDE 27 EAST GARFIELD PARK 27 NEAR WEST SIDE 27 EAST GARFIELD PARK 27 NEAR WEST SIDE 27 EAST GARFIELD PARK 27 NEAR WEST SIDE 27 EAST GARFIELD PARK 28 NEAR WEST SIDE 29 EAST GARFIELD PARK 21 EAST GARFIELD PARK 27 EAST GARFIELD PARK 28 NEAR WEST SIDE 29 EAST GARFIELD PARK 27 HUMBOLDT PARK 27 HUMBOLDT PARK 27 HUMBOLDT PARK | Unverified | 2/18/1986 - 12/2/1974 - 2/27/2019 - |
| 17-07-319-017-0000 16-12-427-028-0000 16-12-427-054-0000 16-13-205-027-0000 16-13-205-027-0000 16-13-205-027-0000 16-13-23-001-0000 16-12-323-001-0000 16-12-312-019-0000 16-12-312-019-0000 16-13-108-012-0000 16-13-116-008-0000 16-13-116-008-0000 16-12-310-00000 16-12-310-00000000000000000000000000000000 | 2847 W MADISON ST 2001 W LAKE ST 2618 W MADISON ST 22 N CAMPBELL AVE 2547 W WARREN BLVD 2654 W WILCOX ST 2654 W ADAMS ST 139 N MOZART ST 131 N MOZART ST 3124 W LAKE ST 2118 N LIBANY AVE 2939 W FIFTH AVE 2534 W WASHINGTON BLVD 2943 W ADAMS ST 2536 W MAYPOLE AVE 2934 W MADISON ST 2932 W MADISON ST 2932 W MADISON ST 2534 W LAKE ST 2741 W JACKSON BLVD 2737 W JACKSON BLVD 3128 W WALNUT ST 639 N TRUMBULL AVE 3154 W WALNUT ST | Owned by City | C1-2 C1-2 C2-2 M1-1 RT-4 M1-2 M1-2 M1-2 M1-2 RT-4 RT-4 C1-2 M1-1 RT-4 PMD 4 C1-2 PMD 4 RT-4 RT-4 RT-4 RT-4 RT-4 RT-4 RT-4 RT- | 27 EAST GARFIELD PARK 27 EAST GARRIELD PARK 27 NEAR WEST SIDE 27 EAST GARFIELD PARK 27 NEAR WEST SIDE 27 EAST GARFIELD PARK 27 NEAR WEST SIDE 28 EAST GARFIELD PARK 27 HUMBOLDT PARK 27 HUMBOLDT PARK 27 HAST GARFIELD PARK 28 HAST GARFIELD PARK 29 HAST GARFIELD PARK 21 HAST GARFIELD PARK | Unverified Partially Verified Verified Unverified Unverified Unverified Unverified Unverified Unverified Unverified | |
| 12-07-319-017-0000 16-12-427-028-0000 16-12-427-054-0000 16-12-427-062-0000 16-13-205-027-0000 16-13-205-027-0000 16-13-33-001-0000 16-12-332-001-0000 16-12-312-019-0000 16-12-312-019-0000 16-13-116-008-0000 16-13-116-008-0000 16-12-310-310-30000 16-12-310-308-0000 16-12-310-308-0000 16-12-310-00000 16-113-216-009-0000 16-113-216-009-0000 16-113-216-009-0000 16-113-210-00000 16-113-210-00000 16-113-210-000000 16-113-210-0000000000000000000000000000000 | 2847 W MADISON ST 2001 W LAKE ST 2618 W MADISON ST 22 N CAMPBELL AVE 2547 W WARREN BLVD 2634 W WILCOX ST 2654 W ADAMS ST 139 N MOZART ST 131 N MOZART ST 3124 W LAKE ST 218 N ALBANY AVE 2534 W WASHINGTON BLVD 2943 W ADAMS ST 2536 W MAYPOLE AVE 2934 W MADISON ST 2932 W MADISON ST 2932 W MADISON ST 2737 W JACKSON BLVD 2737 W JACKSON BLVD 2737 W JACKSON BLVD 3128 W WALNUT ST 639 N TRUMBULL AVE 3154 W WALNUT ST 639 N TRUMBULL AVE 3154 W WALNUT ST | Owned by City | C1-2 C1-2 C2-2 M1-1 RT-4 M1-2 M1-2 M1-2 RT-4 RT-4 C1-2 M1-1 RT-4 PMD 4 C1-2 C1-2 PMD 4 RT-4 RT-4 RT-4 RT-4 RT-4 RT-4 RT-4 RT- | 27 EAST GARFIELD PARK 27 EAST GARRIELD PARK 27 NEAR WEST SIDE 27 EAST GARFIELD PARK 27 EAST GARFIELD PARK 27 EAST GARFIELD PARK 27 EAST GARFIELD PARK 28 EAST GARFIELD PARK 29 EAST GARFIELD PARK 20 EAST GARFIELD PARK 21 EAST GARFIELD PARK 22 EAST GARFIELD PARK 23 NEAR WEST SIDE 24 EAST GARFIELD PARK 25 NEAR WEST SIDE 26 EAST GARFIELD PARK 27 NEAR WEST SIDE 27 EAST GARFIELD PARK 28 EAST GARFIELD PARK 29 EAST GARFIELD PARK 21 EAST GARFIELD PARK 22 EAST GARFIELD PARK 23 EAST GARFIELD PARK 24 EAST GARFIELD PARK 25 EAST GARFIELD PARK 26 EAST GARFIELD PARK 27 EAST GARFIELD PARK 27 EAST GARFIELD PARK 28 EAST GARFIELD PARK 27 EAST GARFIELD PARK 28 EAST GARFIELD PARK 29 EAST GARFIELD PARK 21 EAST GARFIELD PARK 21 EAST GARFIELD PARK 22 EAST GARFIELD PARK 23 EAST GARFIELD PARK 24 EAST GARFIELD PARK 25 EAST GARFIELD PARK 26 EAST GARFIELD PARK 27 EAST GARFIELD PARK 28 EAST GARFIELD PARK 29 EAST GARFIELD PARK 21 EAST GARFIELD PARK 21 EAST GARFIELD PARK 21 EAST GARFIELD PARK 21 EAST GARFIELD PARK 22 EAST GARFIELD PARK 23 EAST GARFIELD PARK 24 EAST GARFIELD PARK 25 EAST GARFIELD PARK 26 EAST GARFIELD PARK 27 EAST GARFIELD PARK 27 EAST GARFIELD PARK 28 EAST GARFIELD PARK 29 EAST GARFIELD PARK 21 EAST GARFIELD PARK 22 EAST GARFIELD PARK 21 EAST GA | Unverified Partially Verified Partially Verified Partially Verified Unverified Unverified Unverified Unverified Unverified Unverified Unverified Unverified Unverified | 2/18/1986 - 12/2/1974 - 2/27/2019 - |
| 12-07-319-017-0000 16-12-427-028-0000 16-12-427-054-0000 16-12-427-062-0000 16-13-205-027-0000 16-13-205-027-0000 16-13-332-001-0000 16-12-333-001-0000 16-12-312-019-0000 16-13-312-019-0000 16-13-316-008-0000 16-13-316-008-0000 16-12-310-018-0000 16-12-310-018-0000 16-12-310-018-0000 16-12-310-018-0000 16-12-310-018-0000 16-12-310-018-0000 16-13-216-008-0000 16-13-216-008-0000 16-13-216-008-0000 16-13-216-008-0000 16-11-213-008-0000 16-11-213-008-0000 16-11-213-008-0000 16-11-213-008-0000 16-11-213-008-0000 16-11-213-008-0000 16-11-213-008-0000 | 2847 W MADISON ST 2001 W LAKE ST 2618 W MADISON ST 22 N CAMPBELL AVE 2547 W WARREN BLVD 2634 W WILCON ST 2654 W ADAMS ST 139 N MOZART ST 131 N MOZART ST 131 N MOZART ST 3124 W LAKE ST 218 N ALBANY AVE 2939 W FIFTH AVE 2534 W WASHINGTON BLVD 2943 W ADAMS ST 2536 W MADISON ST 2932 W MADISON ST 2932 W MADISON ST 2932 W MADISON ST 2549 W LAKE ST 2741 W JACKSON BLVD 2737 W JACKSON BLVD 2737 W JACKSON BLVD 3128 W WALNUT ST 639 N TRUMBULL AVE 3154 W WALNUT ST 63156 W LAKE ST 3156 W LAKE ST | Owned by City - | C1-2 C1-2 C2-2 M1-1 RT-4 M1-2 M1-2 M1-2 RT-4 RT-4 C1-2 M1-1 RT-4 PMD 4 C1-2 C1-2 PMD 4 RT-4 RT-4 RT-4 RT-4 RT-4 RT-4 RT-4 RT- | 27 EAST GARFIELD PARK 27 EAST GARFIELD PARK 27 NEAR WEST SIDE 27 EAST GARFIELD PARK 27 NEAR WEST SIDE 27 EAST GARFIELD PARK 27 NEAR WEST SIDE 27 EAST GARFIELD PARK 27 NEAR WEST SIDE 27 EAST GARFIELD PARK 28 TEAST GARFIELD PARK 29 EAST GARFIELD PARK 21 EAST GARFIELD PARK 27 EAST GARFIELD PARK 28 EAST GARFIELD PARK 29 EAST GARFIELD PARK 21 EAST GARFIELD PARK 21 EAST GARFIELD PARK 22 EAST GARFIELD PARK 23 EAST GARFIELD PARK 24 EAST GARFIELD PARK 26 EAST GARFIELD PARK 27 EAST GARFIELD PARK 28 EAST GARFIELD PARK 29 EAST GARFIELD PARK 21 EAST GARFIELD PARK 21 EAST GARFIELD PARK 22 EAST GARFIELD PARK 23 EAST GARFIELD PARK 24 EAST GARFIELD PARK 25 EAST GARFIELD PARK 26 EAST GARFIELD PARK 27 EAST GARFIELD PARK 28 EAST GARFIELD PARK 28 EAST GARFIELD PARK 29 EAST GARFIELD PARK 20 EAST GARFIELD PARK 21 EAST GARFIELD PARK 22 EAST GARFIELD PARK 23 EAST GARFIELD PARK 24 EAST GARFIELD PARK 25 EAST GARFIELD PARK 26 EAST GARFIELD PARK 27 EAST GARFIELD PARK 28 EAST GARFIELD PARK 29 EAST GARFIELD PARK 21 EAST GARFIELD PARK 22 EAST GARFIELD PARK 23 EAST GARFIELD PARK 24 EAST GARFIELD PARK 25 EAST GARFIELD PARK 26 EAST GARFIELD PARK 27 EAST GARFIELD PARK 28 EAST GARFIELD PARK 29 EAST GARFIELD PARK 21 EAST G | Unverified | 2/18/1986 - 12/2/1974 - 2/27/2019 - |
| 17-07-319-017-0000 16-12-427-028-0000 16-12-427-054-0000 16-13-205-027-0000 16-13-205-027-0000 16-13-205-027-0000 16-13-23-001-0000 16-12-323-001-0000 16-12-312-019-0000 16-12-312-019-0000 16-13-108-012-0000 16-13-116-008-0000 16-13-116-008-0000 16-12-310-00000 16-12-310-00000000000000000000000000000000 | 2847 W MADISON ST 2001 W LAKE ST 2618 W MADISON ST 22 N CAMPBELL AVE 2547 W WARREN BLVD 2634 W WILCOX ST 2654 W ADAMS ST 139 N MOZART ST 131 N MOZART ST 3124 W LAKE ST 2118 N LABANY AVE 2939 W FIFTH AVE 2534 W WASHINGTON BLVD 2943 W ADAMS ST 2536 W MAYPOLE AVE 2934 W MADISON ST 2932 W MADISON ST 2932 W MADISON ST 2932 W JAKE ST 2741 W JACKSON BLVD 3128 W WALNUT ST 639 N TRUMBULL AVE 3154 W WALNUT ST 3156 W LAKE ST | Owned by City | C1-2 C1-2 C2-2 M1-1 RT-4 M1-2 M1-2 M1-2 M1-2 RT-4 RT-4 C1-2 M1-1 RT-4 PMD 4 C1-2 PMD 4 RT-4 RT-4 RT-4 RT-4 RT-4 RT-4 RT-4 RT- | 27 EAST GARFIELD PARK 27 EAST GARRIELD PARK 27 NEAR WEST SIDE 27 EAST GARFIELD PARK 27 EAST GARRIELD PARK 27 EAST GARRIELD PARK 28 EAST GARRIELD PARK 29 EAST GARRIELD PARK 27 EAST GARRIELD PARK 27 EAST GARRIELD PARK 28 NEAR WEST SIDE 29 EAST GARRIELD PARK 27 NEAR WEST SIDE 27 EAST GARRIELD PARK 28 EAST GARRIELD PARK 29 NEAR WEST SIDE 21 EAST GARRIELD PARK 27 EAST GARRIELD PARK 27 EAST GARRIELD PARK 28 EAST GARRIELD PARK 29 EAST GARRIELD PARK 21 EAST GARRIELD PARK 21 EAST GARRIELD PARK 22 EAST GARRIELD PARK 23 EAST GARRIELD PARK 24 EAST GARRIELD PARK 26 EAST GARRIELD PARK 27 EAST GARRIELD PARK 28 EAST GARRIELD PARK 29 EAST GARRIELD PARK 21 EAST GARRIELD PARK 21 EAST GARRIELD PARK 21 EAST GARRIELD PARK 21 EAST GARRIELD PARK 22 EAST GARRIELD PARK 23 EAST GARRIELD PARK 24 EAST GARRIELD PARK 26 EAST GARRIELD PARK 27 EAST GARRIELD PARK 28 EAST GARRIELD PARK 29 EAST GARRIELD PARK 21 EAST GARRIELD PARK 21 EAST GARRIELD PARK 22 EAST GARRIELD PARK 23 EAST GARRIELD PARK 24 EAST GARRIELD PARK 25 EAST GARRIELD PARK 26 EAST GARRIELD PARK 27 EAST GARRIELD PARK 27 EAST GARRIELD PARK 28 EAST GARRIELD PARK 29 EAST GARRIELD PARK 21 EAST GARRIELD PARK 21 EAST GARRIELD PARK 21 EAST GARRIELD PARK 21 EAST GARRIELD PARK 22 EAST GARRIELD PARK 23 EAST GARRIELD PARK 24 EAST GARRIELD PARK 25 EAST GARRIELD PARK 26 EAST GARRIELD PARK 27 EAST GARRIE | Unverified Partially Verified Partially Verified Verified Unverified | 2/18/1986 - 12/2/1974 - 2/27/2019 - - 5/29/1969 - |
| 12-07-319-017-0000 16-12-427-028-0000 16-12-427-054-0000 16-12-427-062-0000 16-13-205-027-0000 16-13-205-027-0000 16-13-33-001-0000 16-12-332-001-0000 16-12-312-019-0000 16-12-312-019-0000 16-12-312-019-0000 16-13-116-008-0000 16-13-116-008-0000 16-12-310-009-0000 16-12-310-009-0000 16-12-310-009-0000 16-12-310-009-0000 16-12-310-009-0000 16-11-211-008-0000 16-11-211-008-0000 16-11-211-008-0000 16-11-211-008-0000 16-11-211-008-0000 16-11-211-008-0000 16-11-211-008-0000 16-11-211-008-0000 16-11-211-008-0000 16-11-211-008-0000 16-11-211-008-0000 16-11-211-008-0000 16-11-211-008-0000 16-11-211-008-0000 | 2847 W MADISON ST 2001 W LAKE ST 2018 W MADISON ST 22 N CAMPBELL AVE 2547 W WARREN BLVD 2634 W WILCON ST 2654 W ADAMS ST 139 N MOZART ST 131 N MOZART ST 131 N MOZART ST 3124 W LAKE ST 218 N ALBANY AVE 2939 W FIFTH AVE 2534 W WASHINGTON BLVD 2943 W ADAMS ST 2536 W MAYPOLE AVE 2934 W MADISON ST 2536 W MAYPOLE AVE 2934 W MADISON ST 2549 W LAKE ST 2741 W JACKSON BLVD 2737 W JACKSON BLVD 2737 W JACKSON BLVD 2737 W JACKSON BLVD 3128 W WALNUT ST 639 N TRUMBULL AVE 3154 W WALNUT ST 3156 W LAKE ST 3314 W OHIO ST 550 N TRUMBULL AVE 550 N TRUMBULL AVE 551 W WALNUT ST 550 N TRUMBULL AVE | Owned by City | C1-2 C1-2 C2-2 M1-1 RT-4 M1-2 M1-2 M1-2 RT-4 RT-4 C1-2 M1-1 RT-4 PMD 4 C1-2 C1-2 PMD 4 RT-4 RT-4 RT-4 RT-4 RT-4 RT-4 RT-3 RT-4 RT-4 RT-4 RT-4 RT-4 RT-4 RT-4 RT-4 | 27 EAST GARFIELD PARK 27 EAST GARFIELD PARK 27 NEAR WEST SIDE 27 EAST GARFIELD PARK 27 EAST GARFIELD PARK 28 EAST GARFIELD PARK 29 EAST GARFIELD PARK 20 EAST GARFIELD PARK 21 EAST GARFIELD PARK 22 EAST GARFIELD PARK 23 NEAR WEST SIDE 24 EAST GARFIELD PARK 26 NEAR WEST SIDE 27 EAST GARFIELD PARK 27 NEAR WEST SIDE 28 EAST GARFIELD PARK 29 NEAR WEST SIDE 27 EAST GARFIELD PARK 28 TEAST GARFIELD PARK 29 EAST GARFIELD PARK 21 EAST GARFIELD PARK 27 HUMBOLDT PARK 28 HUMBOLDT PARK 28 HUMBOLDT PARK 28 HUMBOLDT PARK 29 HUMBOLDT PARK 29 HUMBOLDT PARK 21 HUMBOLDT PARK 22 HUMBOLDT PARK 23 HUMBOLDT PARK 24 HUMBOLDT PARK 25 HUMBOLDT PARK 26 HUMBOLDT PARK 27 HUMBOLDT PARK 28 HUMBOLDT PARK 28 HUMBOLDT PARK 28 HUMBOLDT PARK 28 HUMBOLDT PARK 29 HUMBOLDT PARK 21 HUMBOLDT PARK | Unverified | 2/18/1986 - 12/2/1974 - 2/27/2019 - |
| 12-07-319-017-0000 16-12-427-028-0000 16-12-427-054-0000 16-12-427-062-0000 16-13-205-027-0000 16-13-205-027-0000 16-13-338-001-0000 16-12-333-001-0000 16-12-312-019-0000 16-12-312-019-0000 16-13-116-008-0000 16-13-316-008-0000 16-12-310-0000 16-12-310-0000 16-12-310-0000 16-12-310-0000 16-12-310-0000 16-12-310-00000 16-12-310-00000 16-13-216-008-0000 16-13-216-008-0000 16-13-216-008-0000 16-11-213-008-0000 16-11-213-008-0000 16-11-213-008-0000 16-11-213-008-0000 16-11-213-008-0000 16-11-213-008-0000 16-11-213-008-0000 16-11-213-008-0000 16-11-213-008-0000 16-11-213-008-0000 16-11-213-008-0000 16-11-213-008-0000 16-11-213-008-0000 | 2847 W MADISON ST 2001 W LAKE ST 2018 W MADISON ST 22 N CAMPBELL AVE 2547 W WARREN BLVD 2634 W WILCON ST 2654 W ADAMS ST 139 N MOZART ST 131 N MOZART ST 131 N MOZART ST 3124 W LAKE ST 218 N ALBANY AVE 2939 W FIFTH AVE 2534 W WASHINGTON BLVD 2943 W ADAMS ST 2536 W MADISON ST 2932 W MADISON ST 2932 W MADISON ST 2932 W MADISON ST 2549 W LAKE ST 2741 W JACKSON BLVD 2737 W JACKSON BLVD 2737 W JACKSON BLVD 3128 W WALNUT ST 639 N TRUMBULL AVE 3154 W WALNUT ST 3156 W LAKE ST 3114 W OHIO ST 550 N TRUMBULL AVE 2112 W VAN BUREN ST 2563 W LAKE ST | Owned by City | C1-2 C1-2 C1-2 C2-2 M1-1 RT-4 M1-2 M1-2 M1-2 RT-4 RT-4 RT-4 PMD 4 C1-2 C1-2 PMD 4 RT-4 RT-4 RT-4 RT-4 RT-4 RT-4 RT-4 RT- | 27 EAST GARFIELD PARK 27 EAST GARRIELD PARK 27 NEAR WEST SIDE 27 EAST GARRIELD PARK 27 NEAR WEST SIDE 27 EAST GARRIELD PARK 27 NEAR WEST SIDE 27 EAST GARRIELD PARK 27 NEAR WEST SIDE 27 EAST GARRIELD PARK 28 EAST GARRIELD PARK 29 EAST GARRIELD PARK 21 EAST GARRIELD PARK 21 EAST GARRIELD PARK 22 EAST GARRIELD PARK 23 HUMBOLDT PARK 24 EAST GARRIELD PARK 25 HUMBOLDT PARK 26 HUMBOLDT PARK 27 HARR WEST SIDE | Unverified | 2/18/1986 - 12/2/1974 - 2/27/2019 - - 5/29/1969 - |
| 17-07-319-017-0000 16-12-427-028-0000 16-12-427-054-0000 16-12-327-054-0000 16-13-205-027-0000 16-13-205-027-0000 16-13-23-001-0000 16-12-323-001-0000 16-12-312-019-0000 16-12-312-019-0000 16-13-108-012-0000 16-13-116-008-0000 16-13-116-008-0000 16-12-310-305-0000 16-12-310-00000 16-12-310-00000 16-12-310-00000000000000000000000000000000 | 2847 W MADISON ST 2001 W LAKE ST 2618 W MADISON ST 22 N CAMPBELL AVE 2547 W WARREN BLVD 2634 W WILCOX ST 2654 W ADAMS ST 139 N MOZART ST 131 N MOZART ST 3124 W LAKE ST 218 N ALBANY AVE 2939 W FIFTH AVE 2534 W WASHINGTON BLVD 2943 W ADAMS ST 2536 W MAYPOLE AVE 2934 W MADISON ST 2932 W MADISON ST 2932 W MADISON ST 2932 W MADISON ST 2931 W ALAKE ST 2741 W JACKSON BLVD 3128 W WALNUT ST 639 N TRUMBULL AVE 3154 W WALNUT ST 3156 W LAKE ST 3314 W OHIO ST 550 N TRUMBULL AVE 2912 W VAN BUREN ST 2563 W LAKE ST | Owned by City | C1-2 C1-2 C2-2 M1-1 RT-4 M1-2 M1-2 M1-2 RT-4 RT-4 RT-4 PMD 4 C1-2 PMD 4 RT-4 RT-4 RT-4 RT-4 RT-4 RT-4 RT-4 RT- | 27 EAST GARFIELD PARK 27 EAST GARRIELD PARK 27 NEAR WEST SIDE 27 EAST GARFIELD PARK 27 EAST GARRIELD PARK 27 EAST GARRIELD PARK 27 EAST GARRIELD PARK 28 EAST GARRIELD PARK 29 EAST GARRIELD PARK 20 EAST GARRIELD PARK 21 EAST GARRIELD PARK 22 EAST GARRIELD PARK 23 NEAR WEST SIDE 24 EAST GARRIELD PARK 26 EAST GARRIELD PARK 27 EAST GARRIELD PARK 28 EAST GARRIELD PARK 29 EAST GARRIELD PARK 21 EAST GARRIELD PARK 21 EAST GARRIELD PARK 22 EAST GARRIELD PARK 23 EAST GARRIELD PARK 24 EAST GARRIELD PARK 25 EAST GARRIELD PARK 26 EAST GARRIELD PARK 27 EAST GARRIELD PARK 28 EAST GARRIELD PARK 29 EAST GARRIELD PARK 21 EAST GARRIELD PARK 21 EAST GARRIELD PARK 22 EAST GARRIELD PARK 23 EAST GARRIELD PARK 24 EAST GARRIELD PARK 26 EAST GARRIELD PARK 27 EAST GARRIELD PARK 27 EAST GARRIELD PARK 28 EAST GARRIELD PARK 29 EAST GARRIELD PARK 21 EAST GARRIELD PARK 21 EAST GARRIELD PARK 22 EAST GARRIELD PARK 23 EAST GARRIELD PARK 24 EAST GARRIELD PARK 25 EAST GARRIELD PARK 26 EAST GARRIELD PARK 27 EAST GARRIELD PARK 28 EAST GARRIELD PARK 29 EAST GARRIELD PARK 21 EAST GARRIELD PARK 21 EAST GARRIELD PARK 21 EAST GARRIELD PARK 22 EAST GARRIELD PARK 23 EAST GARRIELD PARK 24 EAST GARRIELD PARK 25 EAST GARRIELD PARK 26 EAST GARRIELD PARK 27 EAST GARRIELD PARK 27 EAST GARRIELD PARK 28 EAST GARRIELD PARK 29 EAST GARRIELD PARK 21 EAST GARRIELD PARK 21 EAST GARRIELD PARK 21 EAST GARRIELD PARK 21 EAST GARRIELD PARK 22 EAST GARRIELD PARK 23 EAST GARRIELD PARK 24 EAST GARRIELD PARK 25 EAST GARRIELD PARK 26 EAST GARRIELD PARK 27 EAST GARRIELD PARK 28 EAST GARRIELD PARK 29 EAST GARRIELD PARK 29 EAST GARRIELD PARK 21 EAS | Unverified | 2/18/1986 - 12/2/1974 - 2/27/2019 - - 5/29/1969 - |
| 12-07-319-017-0000 16-12-427-028-0000 16-12-427-054-0000 16-12-427-062-0000 16-13-205-027-0000 16-13-205-027-0000 16-13-233-001-0000 16-12-312-019-0000 16-12-312-019-0000 16-12-312-019-0000 16-13-310-010-0000 16-13-310-0000 16-13-310-0000 16-13-310-000000 16-13-310-00000 16-13-310-00000 16-12-310-00000 16-12-310-000000 16-13-216-008-0000 16-13-216-008-0000 16-13-216-008-0000 16-13-216-008-0000 16-13-216-008-0000 16-13-216-008-0000 16-13-216-008-0000 16-13-216-008-0000 16-13-216-008-0000 16-13-216-008-0000 16-13-216-008-0000 16-13-218-008-0000 16-13-218-008-0000 16-13-218-008-0000 16-13-218-008-0000 16-13-218-008-0000 16-13-218-008-0000 16-13-218-008-0000 16-13-218-008-0000 16-13-218-008-0000 16-13-218-008-0000 16-13-218-008-0000 16-13-218-008-0000 16-13-218-008-0000 16-13-218-008-0000 16-13-218-008-0000 16-13-218-008-0000 | 2847 W MADISON ST 2001 W LAKE ST 2618 W MADISON ST 22 N CAMPBELL AVE 2547 W WARREN BLVD 2634 W WILCON ST 2654 W ADAMS ST 139 N MOZART ST 131 N MOZART ST 131 N MOZART ST 3124 W LAKE ST 218 N ALBANY AVE 2534 W WASHINGTON BLVD 2943 W ADAMS ST 2536 W MAYPOLE AVE 2934 W MADISON ST 2536 W MAYPOLE AVE 2934 W MADISON ST 2737 W JACKSON BLVD 2737 W JACKSON BLVD 2737 W JACKSON BLVD 3128 W WALNUT ST 3156 W LAKE ST 314 W OHIO ST 550 N TRUMBULL AVE 2912 W WAN BUREN ST 2563 W LAKE ST 2563 W LAKE ST 2563 W LAKE ST 2565 W TRUMBULL AVE | Owned by City | C1-2 C1-2 C2-2 M1-1 RT-4 M1-2 M1-2 M1-2 RT-4 RT-4 C1-2 M1-1 RT-4 PMD 4 C1-2 C1-2 PMD 4 RT-4 RT-4 RT-4 RT-4 RT-4 RT-4 RT-4 RT- | 27 EAST GARFIELD PARK 27 EAST GARFIELD PARK 27 EAST GARFIELD PARK 27 NEAR WEST SIDE 27 NEAR WEST SIDE 27 NEAR WEST SIDE 27 NEAR WEST SIDE 27 EAST GARFIELD PARK 27 EAST GARFIELD PARK 28 EAST GARFIELD PARK 29 EAST GARFIELD PARK 20 EAST GARFIELD PARK 21 EAST GARFIELD PARK 22 EAST GARFIELD PARK 23 EAST GARFIELD PARK 24 EAST GARFIELD PARK 25 EAST GARFIELD PARK 26 EAST GARFIELD PARK 27 NEAR WEST SIDE 27 EAST GARFIELD PARK 27 NEAR WEST SIDE 28 EAST GARFIELD PARK 29 EAST GARFIELD PARK 21 EAST GARFIELD PARK 21 EAST GARFIELD PARK 22 EAST GARFIELD PARK 23 EAST GARFIELD PARK 24 EAST GARFIELD PARK 25 EAST GARFIELD PARK 26 EAST GARFIELD PARK 27 EAST GARFIELD PARK 27 EAST GARFIELD PARK 28 EAST GARFIELD PARK 29 HUMBOLDT PARK 21 HUMBOLDT PARK 21 EAST GARFIELD PARK 22 HAST GARFIELD PARK 23 HUMBOLDT PARK 24 HUMBOLDT PARK 25 EAST GARFIELD PARK 26 HEART WEST SIDE 27 NEAR WEST SIDE 27 HUMBOLDT PARK | Unverified | 2/18/1986 - 12/2/1974 - 2/27/2019 - - 5/29/1969 - |
| 12-07-319-017-0000 16-12-427-028-0000 16-12-427-054-0000 16-12-427-062-0000 16-13-205-027-0000 16-13-205-027-0000 16-13-330-021-0000 16-12-333-001-0000 16-12-312-019-0000 16-12-312-019-0000 16-13-116-008-0000 16-13-316-008-0000 16-12-310-0000 16-12-310-0000 16-12-310-0000 16-12-310-0000 16-12-310-0000 16-12-310-0000 16-12-310-0000 16-11-3116-008-0000 16-11-3116-008-0000 16-11-3116-008-0000 16-11-3116-008-0000 16-11-3116-008-0000 16-11-3118-008-0000 16-11-318-008-0000 16-11-318-008-0000 16-11-318-008-0000 16-11-318-008-0000 16-11-318-008-0000 16-11-318-008-0000 16-11-318-008-0000 16-11-318-008-0000 16-11-318-008-0000 16-11-318-008-0000 16-11-318-008-0000 16-11-318-008-0000 16-11-318-008-0000 16-11-318-008-0000 16-11-318-008-0000 16-11-318-008-0000 16-11-318-008-0000 16-11-318-008-0000 | 2847 W MADISON ST 2001 W LAKE ST 2018 W MADISON ST 22 N CAMPBELL AVE 2547 W WARREN BLVD 2634 W WILCON ST 2654 W ADAMS ST 139 N MOZART ST 131 N MOZART ST 131 N MOZART ST 3124 W LAKE ST 218 N ALBANY AVE 2939 W FIFTH AVE 2534 W WASHINGTON BLVD 2943 W ADAMS ST 2536 W MADISON ST 2932 W MADISON ST 2932 W MADISON ST 2549 W LAKE ST 2741 W JACKSON BLVD 2737 W JACKSON BLVD 2737 W JACKSON BLVD 3128 W WALNUT ST 3156 W LAKE ST 3156 W LAKE ST 3156 W LAKE ST 3156 W LAKE ST 2551 W MALWILL AVE 3154 W WALNUT ST 3156 W LAKE ST 3156 W LAKE ST 2551 W AND ST 2552 W MADISON ST 2563 W LAKE ST 2553 W LAKE ST 2554 W LAKE ST 2554 W LAKE ST 2554 W LAKE ST 2552 W MAPPOLE AVE | Owned by City | C1-2 C1-2 C2-2 M1-1 RT-4 M1-2 M1-2 M1-2 M1-2 RT-4 C1-2 M1-1 RT-4 PMD 4 C1-2 C1-2 PMD 4 RT-4 RT-4 RT-4 RT-4 RT-4 RT-4 RT-4 RT- | 27 EAST GARFIELD PARK 27 EAST GARFIELD PARK 27 NEAR WEST SIDE 27 EAST GARFIELD PARK 27 NEAR WEST SIDE 27 EAST GARFIELD PARK 27 NEAR WEST SIDE 27 EAST GARFIELD PARK 27 NEAR WEST SIDE 27 EAST GARFIELD PARK 28 EAST GARFIELD PARK 29 EAST GARFIELD PARK 21 HUMBOLDT PARK 21 HUMBOLDT PARK 27 NEAR WEST SIDE | Unverified | 2/18/1986 - 12/2/1974 - 2/27/2019 - - 5/29/1969 - |
| 12-07-319-017-0000 16-12-427-028-0000 16-12-427-054-0000 16-12-427-062-0000 16-13-205-027-0000 16-13-205-027-0000 16-13-205-027-0000 16-12-312-019-0000 16-12-312-019-0000 16-12-312-019-0000 16-13-116-008-0000 16-13-116-008-0000 16-12-3108-012-0000 16-12-3108-012-0000 16-12-3108-012-0000 16-12-3108-0000 16-12-3108-0000 16-12-3108-0000 16-12-3108-0000 16-12-3108-0000 16-12-3108-0000 16-13-216-009-0000 16-13-216-009-0000 16-13-216-009-0000 16-13-216-009-0000 16-13-118-108-0000 16-13-118-108-0000 16-12-312-008-0000 16-11-218-018-00000 16-11-218-018-00000 16-11-218-018-00000 16-11-218-018-00000 16-11-218-018-00000 16-11-218-018-00000 16-11-218-018-00000 16-11-218-018-00000 16-11-218-018-00000 16-11-218-018-00000 16-11-218-018-00000 16-11-218-018-00000 16-11-218-018-00000 16-11-218-018-000000 16-11-218-018-0000000000000000000000000000 | 2847 W MADISON ST 2001 W LAKE ST 2618 W MADISON ST 22 N CAMPBELL AVE 2547 W WARREN BLVD 2634 W WILCOX ST 2654 W ADAMS ST 139 N MOZART ST 131 N MOZART ST 3124 W LAKE ST 218 N ALBANY AVE 2939 W FIFTH AVE 2534 W WASHINGTON BLVD 2943 W ADAMS ST 2536 W MAYPOLE AVE 2934 W MADISON ST 2932 W MADISON ST 2932 W MADISON ST 2932 W MADISON ST 3128 W LAKE ST 2741 W JACKSON BLVD 3128 W WALNUT ST 3154 W WALNUT ST 3156 W LAKE ST 3314 W OHIO ST 550 N TRUMBULL AVE 2912 W VAN BUREN ST 2549 W LAKE ST 3314 W OHIO ST 550 N TRUMBULL AVE 2912 W VAN BUREN ST 2563 W LAKE ST 2563 W LAKE ST 2564 N LAKE ST 2565 W LAKE ST 2561 N TRUMBULL AVE 2912 W VAN BUREN ST 2565 W LAKE ST 2565 W LAKE ST 2561 N TRUMBULL AVE 2522 W MAYPOLE AVE 1666 W MADISON ST | Owned by City | C1-2 C1-2 C2-2 M1-1 RT-4 M1-2 M1-2 M1-2 RT-4 RT-4 C1-2 M1-1 RT-4 PMD 4 C1-2 PMD 4 RT-4 RT-4 RT-4 RT-4 RT-4 RT-4 RT-4 RT- | 27 EAST GARFIELD PARK 27 EAST GARRIELD PARK 27 NEAR WEST SIDE 27 EAST GARFIELD PARK 27 EAST GARFIELD PARK 27 EAST GARFIELD PARK 28 EAST GARFIELD PARK 29 EAST GARFIELD PARK 20 EAST GARFIELD PARK 21 EAST GARFIELD PARK 22 EAST GARFIELD PARK 23 NEAR WEST SIDE 24 EAST GARFIELD PARK 25 NEAR WEST SIDE 26 EAST GARFIELD PARK 27 EAST GARFIELD PARK 27 EAST GARFIELD PARK 28 EAST GARFIELD PARK 29 EAST GARFIELD PARK 21 EAST GARFIELD PARK 21 EAST GARFIELD PARK 22 EAST GARFIELD PARK 23 EAST GARFIELD PARK 24 EAST GARFIELD PARK 25 EAST GARFIELD PARK 26 EAST GARFIELD PARK 27 EAST GARFIELD PARK 28 EAST GARFIELD PARK 29 EAST GARFIELD PARK 21 EAST GARFIELD PARK 21 EAST GARFIELD PARK 22 EAST GARFIELD PARK 23 EAST GARFIELD PARK 24 EAST GARFIELD PARK 26 EAST GARFIELD PARK 27 EAST GARFIELD PARK 28 EAST GARFIELD PARK 29 EAST GARFIELD PARK 21 EAST GARFIELD PARK 22 EAST GARFIELD PARK 23 EAST GARFIELD PARK 24 EAST GARFIELD PARK 25 EAST GARFIELD PARK 26 EAST GARFIELD PARK 27 EAST GARFIELD PARK 28 EAST GARFIELD PARK 29 EAST GARFIELD PARK 21 EAST GARFIELD PARK 21 EAST GARFIELD PARK 22 EAST GARFIELD PARK 23 EAST GARFIELD PARK 24 EAST GARFIELD PARK 25 EAST GARFIELD PARK 26 EAST GARFIELD PARK 27 EAST GARFIELD PARK 28 EAST GARFIELD PARK 29 EAST GARFIELD PARK 21 EAST GARFIELD PARK 21 EAST GARFIELD PARK 21 EAST GARFIELD PARK 22 EAST GARFIELD PARK 23 EAST GARFIELD PARK 24 EAST GARFIELD PARK 25 EAST GARFIELD PARK 26 EAST GARFIELD PARK 27 EAST GARFIELD PARK 27 EAST GARFIELD PARK 28 EAST GARFIELD PARK 29 EAST GARFIELD PARK 21 EAST GARFIELD PARK 21 EAST GARFIELD PARK 21 EAST GARFIELD PARK 21 EAST GARFIELD PARK 22 EAST GARFIELD PARK 24 EAST GARFIELD PARK 25 EAST GARFIELD PARK 26 EAST GARFIELD PARK 27 EAST GARFIELD PARK 27 EAST GARFIELD PARK 28 EAST GARFIELD PARK 29 EAST GARFIELD PARK 29 EAST GARFIELD PARK 21 EAST GARFIELD PARK 21 EAST GARFIELD PARK 21 EAST GARFIELD PARK 21 EAST GARFIELD PARK 22 EAST GARFIELD PARK 25 EAST GARFIELD PARK 26 EAST GARFIELD PARK 27 EAST GA | Unverified | 2/18/1986 - 12/2/1974 - 2/27/2019 - - 5/29/1969 - |
| 12-07-319-017-0000 16-12-427-028-0000 16-12-427-054-0000 16-12-427-054-0000 16-13-205-027-0000 16-13-205-027-0000 16-13-320-0010000 16-12-312-019-0000 16-12-312-019-0000 16-12-312-019-0000 16-13-310-010000 16-13-310-00000 16-13-310-00000 16-13-310-0000000 16-13-310-0000000 16-13-310-000000000000000000000000000000 | 2847 W MADISON ST 2001 W LAKE ST 2018 W MADISON ST 22 N CAMPBELL AVE 2547 W WARREN BLVD 2634 W WILCON ST 2654 W ADAMS ST 139 N MOZART ST 131 N MOZART ST 131 N MOZART ST 3124 W LAKE ST 218 N ALBANY AVE 2939 W FIFTH AVE 2534 W WASHINGTON BLVD 2943 W ADAMS ST 2536 W MAYPOLE AVE 2934 W MADISON ST 2536 W MAYPOLE AVE 2934 W MADISON ST 2549 W LAKE ST 2741 W JACKSON BLVD 2737 W JACKSON BLVD 2737 W JACKSON BLVD 3128 W WALNUT ST 639 N TRUMBULL AVE 3154 W WALNUT ST 3156 W LAKE ST 2563 W LAKE ST 2565 W TRUMBULL AVE 2512 W WANDISON ST 3146 W WARREN BLVD 3126 W MAPPOLE AVE 2522 W MAYPOLE AVE 2522 W MAYPOLE AVE | Owned by City | C1-2 C1-2 C2-2 M1-1 RT-4 M1-2 M1-2 M1-2 RT-4 RT-4 C1-2 M1-1 RT-4 PMD 4 C1-2 C1-2 PMD 4 RT-4 RT-4 RT-4 RT-4 RT-4 RT-4 RT-4 RT- | 27 EAST GARFIELD PARK 27 EAST GARFIELD PARK 27 NEAR WEST SIDE 27 EAST GARFIELD PARK 27 EAST GARFIELD PARK 28 EAST GARFIELD PARK 29 EAST GARFIELD PARK 20 EAST GARFIELD PARK 21 EAST GARFIELD PARK 22 EAST GARFIELD PARK 23 NEAR WEST SIDE 24 EAST GARFIELD PARK 26 NEAR WEST SIDE 27 EAST GARFIELD PARK 27 NEAR WEST SIDE 28 EAST GARFIELD PARK 29 NEAR WEST SIDE 21 EAST GARFIELD PARK 21 EAST GARFIELD PARK 21 EAST GARFIELD PARK 22 EAST GARFIELD PARK 23 EAST GARFIELD PARK 24 EAST GARFIELD PARK 25 EAST GARFIELD PARK 26 EAST GARFIELD PARK 27 EAST GARFIELD PARK 28 EAST GARFIELD PARK 29 EAST GARFIELD PARK 21 EAST GARFIELD PARK 21 EAST GARFIELD PARK 22 EAST GARFIELD PARK 23 HUMBOLDT PARK 24 HUMBOLDT PARK 25 EAST GARFIELD PARK 26 HUMBOLDT PARK 27 HEAR WEST SIDE 27 NEAR WEST SIDE 28 EAST GARFIELD PARK | Unverified | 2/18/1986 - 12/2/1974 - 2/27/2019 - - 5/29/1969 - |
| 12-07-319-017-0000 16-12-427-028-0000 16-12-427-054-0000 16-12-427-062-0000 16-13-205-027-0000 16-13-205-027-0000 16-13-330-021-0000 16-12-333-001-0000 16-12-312-019-0000 16-12-312-019-0000 16-13-3116-008-0000 16-13-3116-008-0000 16-12-310-038-0000 16-12-310-038-0000 16-12-310-038-0000 16-12-310-038-0000 16-12-3116-008-0000 16-13-3116-008-0000 16-13-3116-008-0000 16-13-3116-008-0000 16-13-3116-008-0000 16-13-3116-008-0000 16-13-3116-008-0000 16-13-3116-008-0000 16-13-3118-008-0000 16-13-3118-008-0000 16-13-318-008-0000 16-11-2118-008-0000 16-11-218-008-0000 16-11-218-008-0000 16-11-218-008-0000 16-11-218-008-0000 16-11-218-008-0000 16-11-218-008-0000 16-11-218-008-0000 16-11-218-008-0000 16-11-218-008-0000 16-11-218-008-0000 16-11-218-008-0000 16-11-218-008-0000 16-11-218-008-0000 16-11-218-008-0000 16-11-218-008-0000 16-11-218-008-0000 16-11-218-008-0000 16-11-218-008-0000 16-11-218-008-0000 16-11-218-008-0000 | 2847 W MADISON ST 2001 W LAKE ST 2618 W MADISON ST 22 N CAMPBELL AVE 2547 W WARREN BLVD 2654 W WILCOX ST 2654 W ADAMS ST 139 N MOZART ST 131 N MOZART ST 1311 N MOZART ST 13124 W LAKE ST 2118 A LLBANY AVE 2939 W FIFTH AVE 2534 W WASHINGTON BLVD 2943 W ADAMS ST 2536 W MAYPOLE AVE 2934 W MADISON ST 2536 W MAYPOLE AVE 2934 W MADISON ST 2549 W LAKE ST 2741 W JACKSON BLVD 3128 W WALNUT ST 3639 N TRUMBULL AVE 3154 W WALNUT ST 3156 W LAKE ST 3314 W OHIO ST 550 N TRUMBULL AVE 2912 W VAN BUREN ST 2553 W LAKE ST 2545 W LAKE ST 2554 N LAKE ST 2554 N LAKE ST 2555 W LAKE ST 2555 W LAKE ST 2556 W LAKE ST 2556 W LAKE ST 2559 W LAKE ST 2559 W LAKE ST 2569 M LAKE ST 2569 W LAKE ST 2569 W LAKE ST 2561 N TRUMBULL AVE 2912 W WAN BUREN ST 2562 W MAYPOLE AVE 1666 W MADISON ST 3146 W WARREN BLVD 3123 W LAKE ST | Owned by City | C1-2 C1-2 C2-2 M1-1 RT-4 M1-2 M1-2 M1-2 M1-2 RT-4 RT-4 C1-2 M1-1 RT-4 PMD 4 C1-2 C1-2 PMD 4 RT-4 RT-4 RT-4 RT-4 RT-4 RT-4 RT-4 RT- | 27 EAST GARFIELD PARK 27 EAST GARFIELD PARK 27 NEAR WEST SIDE 28 NEAR WEST SIDE 27 EAST GARFIELD PARK 27 EAST GARFIELD PARK 27 EAST GARFIELD PARK 27 EAST GARFIELD PARK 28 EAST GARFIELD PARK 29 EAST GARFIELD PARK 20 EAST GARFIELD PARK 21 EAST GARFIELD PARK 22 NEAR WEST SIDE 24 EAST GARFIELD PARK 25 NEAR WEST SIDE 26 EAST GARFIELD PARK 27 EAST GARFIELD PARK 28 EAST GARFIELD PARK 29 EAST GARFIELD PARK 21 EAST GARFIELD PARK 21 EAST GARFIELD PARK 22 EAST GARFIELD PARK 23 EAST GARFIELD PARK 24 EAST GARFIELD PARK 25 EAST GARFIELD PARK 26 EAST GARFIELD PARK 27 EAST GARFIELD PARK 28 HUMBOLDT PARK 29 HUMBOLDT PARK 21 HUMBOLDT PARK 21 EAST GARFIELD PARK 22 EAST GARFIELD PARK 23 HUMBOLDT PARK 24 HUMBOLDT PARK 25 NEAR WEST SIDE 26 NEAR WEST SIDE 27 NEAR WEST SIDE 28 NEAR WEST SIDE 27 NEAR WEST SIDE 28 NEAR WEST SIDE 27 NEAR WEST SIDE 28 NEAR WEST SIDE 28 NEAR WEST SIDE 28 NEAR WEST SIDE 28 NEAR WEST SIDE 29 NEAR WEST SIDE 27 NEAR WEST SIDE 28 NEAR WEST SIDE 28 NEAR WEST SIDE 29 NEAR WEST SIDE 27 NEAR WEST SIDE 28 NEAR WEST SIDE 29 NEAR WEST SIDE 27 NEAR WEST SIDE 28 NEAR WEST SIDE 29 NEAR WEST SIDE 27 NEAR WEST SIDE 28 NEAR WEST SIDE 29 NEAR WEST SIDE 29 NEAR WEST SIDE 27 NEAR WEST SIDE 27 NEAR WEST SIDE 27 NEAR WEST SIDE 27 NEAR STATELD PARK 27 EAST GARFIELD PARK 27 EAST | Unverified | 2/18/1986 - 12/2/1974 - 2/27/2019 - - 5/29/1969 - |
| 12-07-319-017-0000 16-12-427-028-0000 16-12-427-054-0000 16-12-427-054-0000 16-13-205-027-0000 16-13-205-027-0000 16-13-33-005-0000 16-12-332-001-0000 16-12-312-019-0000 16-12-312-019-0000 16-12-312-019-0000 16-13-316-008-0000 16-13-316-008-0000 16-12-316-008-0000 16-12-316-008-0000 16-12-316-008-0000 16-12-310-008-0000 16-12-310-008-0000 16-12-310-008-0000 16-12-310-008-0000 16-13-216-009-0000 16-11-211-006-0000 16-11-211-006-0000 16-11-2130-20000 16-11-2130-0000 16-11-2130-0000 16-11-2130-0000 16-11-2130-0000 16-11-2130-0000 16-11-2130-0000 16-11-2130-0000 16-11-2130-0000 16-11-2130-0000 16-11-2130-0000 16-11-2130-0000 16-11-2130-0000 16-11-2130-0000 16-11-2130-0000 16-11-2130-0000 16-11-2130-0000 16-11-2130-0000 16-11-2130-0000 16-11-2130-0000 16-11-2130-0000 16-11-2130-0000 16-11-2130-0000 16-11-2130-0000 16-11-2130-0000 16-11-2130-0000 16-11-2130-0000 16-11-2130-0000 16-11-2130-0000 | 2847 W MADISON ST 2001 W LAKE ST 2618 W MADISON ST 22 N CAMPBELL AVE 2547 W WARREN BLVD 2634 W WILCOX ST 2654 W ADAMS ST 139 N MOZART ST 131 N MOZART ST 131 N MOZART ST 3124 W LAKE ST 218 N ALBANY AVE 2939 W FIFTH AVE 2534 W WASHINGTON BLVD 2943 W ADAMS ST 2536 W MAYPOLE AVE 2934 W MADISON ST 2932 W MADISON ST 2932 W MADISON ST 2932 W JAKE ST 2741 W JACKSON BLVD 2737 W JACKSON BLVD 3128 W WALNUT ST 639 N TRUMBULL AVE 3154 W WALNUT ST 3156 W LAKE ST 3314 W OHIO ST 550 N TRUMBULL AVE 2912 W VAN BUREN ST 2563 W LAKE ST 3514 W CALES ST 5515 N TRUMBULL AVE 2912 W VAN BUREN ST 2563 W LAKE ST 651 N TRUMBULL AVE 2912 W VAN BUREN ST 2565 W LAKE ST 651 N TRUMBULL AVE 2912 W WAYPOLE AVE 1666 W MADISON ST 3146 W WARPER BLVD 3123 W LAKE ST 3146 W WARPER BLVD 3123 W LAKE ST 3146 W WARPER BLVD 3123 W LAKE ST | Owned by City | C1-2 C1-2 C1-2 C2-2 M1-1 RT-4 M1-2 M1-2 M1-2 RT-4 RT-4 C1-2 M1-1 RT-4 PMD 4 C1-2 PMD 4 RT-4 RT-4 RT-4 RT-4 RT-4 RT-4 RT-4 RT- | 27 EAST GARFIELD PARK 27 EAST GARRIELD PARK 27 NEAR WEST SIDE 27 EAST GARFIELD PARK 27 EAST GARFIELD PARK 27 EAST GARFIELD PARK 28 EAST GARFIELD PARK 29 EAST GARFIELD PARK 20 EAST GARFIELD PARK 21 EAST GARFIELD PARK 22 EAST GARFIELD PARK 23 NEAR WEST SIDE 24 EAST GARFIELD PARK 25 NEAR WEST SIDE 26 EAST GARFIELD PARK 27 EAST GARFIELD PARK 28 EAST GARFIELD PARK 29 EAST GARFIELD PARK 21 EAST GARFIELD PARK 21 EAST GARFIELD PARK 22 EAST GARFIELD PARK 23 EAST GARFIELD PARK 24 EAST GARFIELD PARK 25 EAST GARFIELD PARK 26 EAST GARFIELD PARK 27 EAST GARFIELD PARK 28 EAST GARFIELD PARK 29 EAST GARFIELD PARK 21 EAST GARFIELD PARK 21 EAST GARFIELD PARK 22 EAST GARFIELD PARK 23 EAST GARFIELD PARK 24 EAST GARFIELD PARK 26 EAST GARFIELD PARK 27 EAST GARFIELD PARK 28 EAST GARFIELD PARK 29 EAST GARFIELD PARK 21 EAST GARFIELD PARK 21 EAST GARFIELD PARK 22 EAST GARFIELD PARK 23 EAST GARFIELD PARK 24 EAST GARFIELD PARK 25 EAST GARFIELD PARK 26 EAST GARFIELD PARK 27 EAST GARFIELD PARK 28 EAST GARFIELD PARK 28 EAST GARFIELD PARK 29 EAST GARFIELD PARK 21 EAST GARFIELD PARK 22 EAST GARFIELD PARK 23 EAST GARFIELD PARK 24 EAST GARFIELD PARK 25 EAST GARFIELD PARK 26 EAST GARFIELD PARK 27 EAST GARFIELD PARK 27 EAST GARFIELD PARK 28 EAST GARFIELD PARK 29 EAST GARFIELD PARK 21 EAST GARFIELD PARK 22 EAST GARFIELD PARK 21 EAST GARFIELD PARK 22 EAST GARFIELD PARK 23 EAST GARFIELD PARK 24 EAST GARFIELD PARK 25 EAST GARFIELD PARK 26 EAST GARFIELD PARK 27 EAST GARFIELD PARK | Unverified | 2/18/1986 - 12/2/1974 - 2/27/2019 - - 5/29/1969 - |
| 12-07-319-017-0000 16-12-427-028-0000 16-12-427-054-0000 16-12-427-062-0000 16-13-205-027-0000 16-13-205-027-0000 16-13-330-021-0000 16-12-333-001-0000 16-12-312-019-0000 16-12-312-019-0000 16-13-3116-008-0000 16-13-3116-008-0000 16-12-310-038-0000 16-12-310-038-0000 16-12-310-038-0000 16-12-310-038-0000 16-12-3116-008-0000 16-13-3116-008-0000 16-13-3116-008-0000 16-13-3116-008-0000 16-13-3116-008-0000 16-13-3116-008-0000 16-13-3116-008-0000 16-13-3116-008-0000 16-13-3118-008-0000 16-13-3118-008-0000 16-13-318-008-0000 16-11-2118-008-0000 16-11-218-008-0000 16-11-218-008-0000 16-11-218-008-0000 16-11-218-008-0000 16-11-218-008-0000 16-11-218-008-0000 16-11-218-008-0000 16-11-218-008-0000 16-11-218-008-0000 16-11-218-008-0000 16-11-218-008-0000 16-11-218-008-0000 16-11-218-008-0000 16-11-218-008-0000 16-11-218-008-0000 16-11-218-008-0000 16-11-218-008-0000 16-11-218-008-0000 16-11-218-008-0000 16-11-218-008-0000 | 2847 W MADISON ST 2001 W LAKE ST 2618 W MADISON ST 22 N CAMPBELL AVE 2547 W WARREN BLVD 2654 W WILCOX ST 2654 W ADAMS ST 139 N MOZART ST 131 N MOZART ST 1311 N MOZART ST 13124 W LAKE ST 2118 A LLBANY AVE 2939 W FIFTH AVE 2534 W WASHINGTON BLVD 2943 W ADAMS ST 2536 W MAYPOLE AVE 2934 W MADISON ST 2536 W MAYPOLE AVE 2934 W MADISON ST 2549 W LAKE ST 2741 W JACKSON BLVD 3128 W WALNUT ST 3639 N TRUMBULL AVE 3154 W WALNUT ST 3156 W LAKE ST 3314 W OHIO ST 550 N TRUMBULL AVE 2912 W VAN BUREN ST 2553 W LAKE ST 2545 W LAKE ST 2554 N LAKE ST 2554 N LAKE ST 2555 W LAKE ST 2555 W LAKE ST 2556 W LAKE ST 2556 W LAKE ST 2559 W LAKE ST 2559 W LAKE ST 2569 M LAKE ST 2569 W LAKE ST 2569 W LAKE ST 2561 N TRUMBULL AVE 2912 W WAN BUREN ST 2562 W MAYPOLE AVE 1666 W MADISON ST 3146 W WARREN BLVD 3123 W LAKE ST | Owned by City | C1-2 C1-2 C2-2 M1-1 RT-4 M1-2 M1-2 M1-2 M1-2 RT-4 RT-4 C1-2 M1-1 RT-4 PMD 4 C1-2 C1-2 PMD 4 RT-4 RT-4 RT-4 RT-4 RT-4 RT-4 RT-4 RT- | 27 EAST GARFIELD PARK 27 EAST GARFIELD PARK 27 NEAR WEST SIDE 28 NEAR WEST SIDE 27 EAST GARFIELD PARK 27 EAST GARFIELD PARK 27 EAST GARFIELD PARK 27 EAST GARFIELD PARK 28 EAST GARFIELD PARK 29 EAST GARFIELD PARK 20 EAST GARFIELD PARK 21 EAST GARFIELD PARK 22 NEAR WEST SIDE 24 EAST GARFIELD PARK 25 NEAR WEST SIDE 26 EAST GARFIELD PARK 27 EAST GARFIELD PARK 28 EAST GARFIELD PARK 29 EAST GARFIELD PARK 21 EAST GARFIELD PARK 21 EAST GARFIELD PARK 22 EAST GARFIELD PARK 23 EAST GARFIELD PARK 24 EAST GARFIELD PARK 25 EAST GARFIELD PARK 26 EAST GARFIELD PARK 27 EAST GARFIELD PARK 28 HUMBOLDT PARK 29 HUMBOLDT PARK 21 HUMBOLDT PARK 21 EAST GARFIELD PARK 22 EAST GARFIELD PARK 23 HUMBOLDT PARK 24 HUMBOLDT PARK 25 NEAR WEST SIDE 26 NEAR WEST SIDE 27 NEAR WEST SIDE 28 NEAR WEST SIDE 27 NEAR WEST SIDE 28 NEAR WEST SIDE 27 NEAR WEST SIDE 28 NEAR WEST SIDE 28 NEAR WEST SIDE 28 NEAR WEST SIDE 28 NEAR WEST SIDE 29 NEAR WEST SIDE 27 NEAR WEST SIDE 28 NEAR WEST SIDE 28 NEAR WEST SIDE 29 NEAR WEST SIDE 27 NEAR WEST SIDE 28 NEAR WEST SIDE 29 NEAR WEST SIDE 27 NEAR WEST SIDE 28 NEAR WEST SIDE 29 NEAR WEST SIDE 27 NEAR WEST SIDE 28 NEAR WEST SIDE 29 NEAR WEST SIDE 29 NEAR WEST SIDE 27 NEAR WEST SIDE 27 NEAR WEST SIDE 27 NEAR WEST SIDE 27 NEAR STATELD PARK 27 EAST GARFIELD PARK 27 EAST | Unverified | 2/18/1986 - 12/2/1974 - 2/27/2019 - - 5/29/1969 - |

| 16-11-209-028-0000 16-11-131-024-0000 | 628 N ST LOUIS AVE 407 N RIDGEWAY AVE | Owned by City - Owned by City - | RS-3 RT-4 | 27 HUMBOLDT PARK 27 HUMBOLDT PARK | Unverified Unverified | |
|-------------------------------------------------------------------------------------------------------------------------------------------------------------------------------------------------------------------------------------------------------------------------------------------------------------------------------------------------------------------------------------------------------------------------------------------------------------------------------------------------------------------------------------------------------------------------------------------------------------------------------------------------------------------------------------------------------------------------------------------------------------------------------------------------------------------------------------------------------------------------------------------------------------------------------------------------------------------------------------------------------------------------------------------------------------------------------------------------------------------------------------------------------------------------------------------------------------------------------------------------------------------------------------------------------------------------------------------------------------------------------------------------------------------------------------------------------------------------------------------------------------------------------|--------------------------------------------------------------------------------------------------------------------------------------------------------------------------------------------------------------------------------------------------------------------------------------------------------------------------------------------------------------------------------------------------------------------------------------------------------------------------------------------------------------------------------------------------------------------------------------------------------------------------------------------------------------------------------------------------------------------------------------------------------------------------------------------------------------------------------------------------------------------------------------------------------------------------------------------------------------------------------------------------------------------------------------------------------------------------------------------------------------------------------------------------------------------------------------------------------------------------------------------------------------------------------------------------------------------------------------------------------------------------------------------------------------------------------------------------------------------------------------------------------------------------------------------------------------------------------------------------------------------------------------------------------------------------------------------------------------------------------------------------------------------------------------------------------------------------------------------------------------------------------------------------------------------------------------------------------------------------------------------------------------------------------------------------------------------------------------------------------------------------------|---------------------------------------------------------------------------------------------------------------------------------------------------------------------------------------------------------------------------------------------------------------------------------------------------------------------------------------------------------------------------------------------------------------------------------------------------------------------------------------------------------------------------------------------------------------------------------------------------------------------------------------------------------------------------------------------------------------------------------------------------------------------------------------------------------------------------------------------------------------------------------------------------------------------------------------------------------------------------------------------------------------------------------------------------------------------------------------------------------------------------------------------------------------------------------------------------------------------------------------------------------------------------------------------------------------------------------------------------------------------------------------------------------------------------------|-----------------------------------------------------------------------------------------------------------------------------------------------------------------------------------------------------------------------------------------------------------------------------------------|--------------------------------------------------------------------------------------------------------------------------------------------------------------------------------------------------------------------------------------------------------------------------------------------------------------------------------------------------------------------------------------------------------------------------------------------------------------------------------------------------------------------------------------------------------------------------------------------------------------------------------------------------------------------------------------------------------------------------------------------------------------------------------------------------------------------------------------------------------------------------------------------------------------------------------------------------------------------------------------------------------------------------------------------------------------------------------------------------------------------------------------------------------------------------------------------------------------------------------------------------------------------------------------------------------------------------------------------------------------------------------------------------------------------------------------------------------------------------------------------------------------------------------------------------------------------------------------------------------------------------------------------------------------------------------------------------------------------------------------------------------------------------------------------------------------------------------------------------------------------------------------------------------------------------------------------------------------------------------------------------------------------------------------------------------------------------------------------------------------------------------|---------------------------------------------------------------------------------------------------------------------------------------------------------------------------------------------------------------------------------------------------------------------------------------------------------------------------------------------------------------------------------------------------------------------------------------------------------------------------------------------------------------------------------------------------------------------------------------------------------------------------------------------------------------------------------------------------------------------------------------------------------------------------------------------------------------------------------------------------------------------------------------------------------------------------------------------------------------------------------------------------------------------------------------------------------------------------------------------------------------------------------------------------------------------------------------------------------------------------------------------------------------------------------------------------------------------------------------------------------------------------------------------------------------------------------------------------------------------------------------------------------------------------------------------------------------------------------------------------------------------------------------------------------------------------------------------------------------------------------------------------------------------------------------------------------------------------------------------------------------------------------------------------------------------------------------------------------------------------|--------------|
| 16-11-132-005-0000 | 3651 W FERDINAND ST | Owned by City - Owned by City - | RT-4 | 27 HUMBOLDT PARK | Partially Verified | 3/30/1972 - |
| 16-11-124-026-0000 | 501 N LAWNDALE AVE | Owned by City - | RT-4 | 27 HUMBOLDT PARK | Unverified | |
| 16-11-121-038-0000 | 500 N HAMLIN AVE | Owned by City - | RT-4 | 27 HUMBOLDT PARK | Unverified | |
| 16-11-121-036-0000 | 506 N HAMLIN AVE | Owned by City - | RT-4 | 27 HUMBOLDT PARK | Unverified | |
| 16-12-107-023-0000 | 524 N ALBANY AVE | Owned by City - | RS-3 | 27 HUMBOLDT PARK | Unverified | |
| 16-11-104-028-0000 | 3740 W HURON ST | Owned by City - | RT-4 | 27 HUMBOLDT PARK | Unverified | |
| 16-11-204-017-0000 | 713 N HOMAN AVE | Owned by City - | RS-3 | 27 HUMBOLDT PARK | Unverified | |
| 16-11-223-003-0000 | 545 N SAWYER AVE | Owned by City - | RT-4 | 27 HUMBOLDT PARK | Partially Verified | 11/23/1981 - |
| 16-11-116-015-0000 | 615 N LAWNDALE AVE | Owned by City - | RT-4 | 27 HUMBOLDT PARK | Unverified | |
| 16-11-113-022-0000 | 621 N AVERS AVE | Owned by City - | RS-3 | 27 HUMBOLDT PARK | Unverified | - |
| 16-13-223-005-0000 | 2743 W GLADYS AVE | Owned by City - | RT-4 | 27 EAST GARFIELD PARK | Verified | 11/19/1998 - |
| 16-02-330-027-0000 | 836 N LAWNDALE AVE | Owned by City - | RS-3 | 27 HUMBOLDT PARK 27 HUMBOLDT PARK | Unverified | - |
| 16-02-415-008-0000 16-02-421-016-0000 | 937 N CENTRAL PARK AVE 821 N ST LOUIS AVE | Owned by City - | RS-3 RS-3 | 27 HUMBOLDT PARK | Unverified Unverified | |
| 16-02-421-016-0000 | 3131 W WASHINGTON BLVD | Owned by City - Owned by City - | RM-5 | 27 EAST GARFIELD PARK | Verified | 7/29/1998 - |
| 16-12-311-055-0000 | 2854 W WALNUT ST | Owned by City - | RT-4 | 27 EAST GARFIELD PARK | Partially Verified | 9/30/1971 - |
| 16-12-416-032-0000 | 2554 W MAYPOLE AVE | Owned by City - | PMD 4 | 27 NEAR WEST SIDE | Partially Verified | 4/24/1968 - |
| 16-12-416-028-0000 | 2564 W MAYPOLE AVE | Owned by City - | PMD 4 | 27 NEAR WEST SIDE | Partially Verified | 5/30/2006 - |
| 16-02-304-015-0000 | 1131 N HAMLIN AVE | Owned by City - | RS-3 | 27 HUMBOLDT PARK | Unverified | |
| 17-18-113-013-0000 | 2341 W ADAMS ST | Owned by City - | RM-5 | 27 NEAR WEST SIDE | Verified | 7/18/2014 - |
| 17-18-113-027-0000 | 2303 W ADAMS ST | Owned by City - | RM-5 | 27 NEAR WEST SIDE | Verified | 7/15/1981 - |
| 16-12-306-028-0000 | 2946 W FULTON ST | Owned by City - | RT-4 | 27 EAST GARFIELD PARK | Verified | 6/7/1999 - |
| 16-13-108-017-0000 | 2919 W MONROE ST | Owned by City - | C1-2 | 27 EAST GARFIELD PARK | Unverified | - |
| 16-12-316-004-0000 | 2819 W WALNUT ST | Owned by City - | RT-4 | 27 EAST GARFIELD PARK | Unverified | - |
| 16-13-103-039-0000 | 2914 W FIFTH AVE | Owned by City - | C1-2 | 27 EAST GARFIELD PARK | Unverified | - |
| 16-13-216-002-0000 | 2755 W JACKSON BLVD | Owned by City - | RT-4 | 27 EAST GARFIELD PARK | Unverified | - |
| 16-13-202-003-0000 | 2557 W MADISON ST | Owned by City - | C1-2 | 27 NEAR WEST SIDE | Unverified | |
| 17-18-219-002-0000 | 1823 W ADAMS ST | Owned by City - | B3-1 | 27 NEAR WEST SIDE | Unverified | - |
| 16-12-320-009-0000 | 3011 W LAKE ST | Owned by City - | M1-2 | 27 EAST GARFIELD PARK | Verified | 2/13/2001 - |
| 16-12-322-007-0000 | 2841 W LAKE ST | Owned by City - | M1-2 | 27 EAST GARFIELD PARK | Unverified | - |
| 16-12-419-006-0000 | 2567 W MAYPOLE AVE | Owned by City - | M1-1 | 27 NEAR WEST SIDE 27 EAST GARFIELD PARK | Unverified | - |
| 16-13-209-012-0000 | 2631 W WILCOX ST | Owned by City - Owned by City - | M1-2 | | Unverified Unverified | |
| 16-13-209-018-0000 16-12-312-014-0000 | 2609 W WILCOX ST 3132 W LAKE ST | Owned by City - Owned by City - | PD 843 M1-3 | 27 EAST GARFIELD PARK 27 EAST GARFIELD PARK | Unverified | - |
| 16-12-416-019-0000 | 2517 W LAKE ST | Owned by City - | PMD 4 | 27 NEAR WEST SIDE | Unverified | |
| 16-12-427-071-0000 | 2551 W WARREN BLVD | Owned by City - | C2-2 | 27 NEAR WEST SIDE | Partially Verified | 6/7/1979 - |
| 16-12-416-037-0000 | 2538 W MAYPOLE AVE | Owned by City - | PMD 4 | 27 NEAR WEST SIDE | Partially Verified | 7/15/2004 - |
| 17-18-113-024-0000 | 2309 W ADAMS ST | Owned by City - | RM-5 | 27 NEAR WEST SIDE | Verified | 10/29/1970 - |
| 17-18-113-028-0000 | 2301 W ADAMS ST | Owned by City - | RM-5 | 27 NEAR WEST SIDE | Verified | 11/17/1978 - |
| 16-12-326-004-0000 | 2955 W WASHINGTON BLVD | Owned by City - | RT-4 | 27 EAST GARFIELD PARK | Verified | 8/27/1998 - |
| 16-12-416-006-0000 | 2559 W LAKE ST | Owned by City - | PMD 4 | 27 NEAR WEST SIDE | Unverified | - |
| 16-13-108-015-0000 | 2931 W FIFTH AVE | Owned by City - | C1-2 | 27 EAST GARFIELD PARK | Unverified | - |
| 16-11-223-004-0000 | 543 N SAWYER AVE | Owned by City - | RT-4 | 27 HUMBOLDT PARK | Unverified | |
| 16-12-416-035-0000 | 2544 W MAYPOLE AVE | Owned by City - | PMD 4 | 27 NEAR WEST SIDE | Unverified | - |
| 16-12-416-023-0000 | 2507 W LAKE ST | Owned by City - | PMD 4 | 27 NEAR WEST SIDE | Unverified | - |
| 16-11-219-019-0000 | 528 N HOMAN AVE | Owned by City - | RT-4 | 27 HUMBOLDT PARK | Verified | 5/9/2016 - |
| 16-12-317-002-0000 | 135 N KEDZIE AVE | Owned by City - | C3-1 | 27 EAST GARFIELD PARK | Unverified | |
| 16-12-317-006-0000 | 3141 W LAKE ST | Owned by City - | C3-1 | 27 EAST GARFIELD PARK | Unverified | - |
| 17-07-429-005-0000 | | | | | | |
| | 1707 W WASHINGTON BLVD | Owned by City - | C1-2 | 27 NEAR WEST SIDE | Unverified | - |
| 17-07-327-014-0000 | 2011 W WASHINGTON BLVD | Owned by City - | RT-4 | 27 NEAR WEST SIDE | Partially Verified | |
| 17-07-327-014-0000 16-11-124-043-0000 | 2011 W WASHINGTON BLVD 506 N MONTICELLO AVE | Owned by City - Owned by City Y | RT-4 RT-4 | 27 NEAR WEST SIDE 27 HUMBOLDT PARK | Partially Verified Verified | 12/20/2018 - |
| 17-07-327-014-0000 16-11-124-043-0000 16-11-211-007-0000 | 2011 W WASHINGTON BLVD 506 N MONTICELLO AVE 637 N TRUMBULL AVE | Owned by City - Owned by City Y Owned by City - | RT-4 RT-4 RS-3 | 27 NEAR WEST SIDE 27 HUMBOLDT PARK 27 HUMBOLDT PARK | Partially Verified Verified Unverified | 12/20/2018 - |
| 17-07-327-014-0000 16-11-124-043-0000 16-11-211-007-0000 16-11-131-022-0000 | 2011 W WASHINGTON BLVD 506 N MONTICELLO AVE 637 N TRUMBULL AVE 411 N RIDGEWAY AVE | Owned by City - Owned by City Y Owned by City - Owned by City - | RT-4 RT-4 RS-3 RT-4 | 27 NEAR WEST SIDE 27 HUMBOLDT PARK 27 HUMBOLDT PARK 27 HUMBOLDT PARK | Partially Verified Verified Unverified Unverified | 12/20/2018 - |
| 17-07-327-014-0000 16-11-124-043-0000 16-11-211-007-0000 16-11-131-022-0000 16-11-131-043-0000 | 2011 W WASHINGTON BLVD 506 N MONTICELLO AVE 637 N TRUMBULL AVE 411 N RIDGEWAY AVE 416 N LAWNDALE AVE | Owned by City - Owned by City Y Owned by City - Owned by City - Owned by City - | RT-4 RT-4 RS-3 RT-4 RT-4 | 27 NEAR WEST SIDE 27 HUMBOLDT PARK 27 HUMBOLDT PARK 27 HUMBOLDT PARK 27 HUMBOLDT PARK | Partially Verified Verified Unverified Unverified Unverified | 12/20/2018 - |
| 17-07-327-014-0000 16-11-124-043-0000 16-11-211-007-0000 16-11-131-022-0000 16-11-131-043-0000 16-12-109-018-0000 | 2011 W WASHINGTON BLVD 506 N MONTICELLO AVE 637 N TRUMBULL AVE 411 N RIDGEWAY AVE 416 N LAWNDALE AVE 428 N TROY ST | Owned by City - Owned by City Y Owned by City - Owned by City - Owned by City - Owned by City - | RT-4 RT-4 RS-3 RT-4 RT-4 RS-3 | 27 NEAR WEST SIDE 27 HUMBOLDT PARK | Partially Verified Verified Unverified Unverified Unverified Unverified | |
| 17-07-327-014-0000 16-11-124-043-0000 16-11-211-007-0000 16-11-131-022-0000 16-11-131-043-0000 | 2011 W WASHINGTON BLVD 506 N MONTICELLO AVE 637 N TRUMBULL AVE 411 N RIDGEWAY AVE 416 N LAWNDALE AVE | Owned by City - Owned by City Y Owned by City - | RT-4 RT-4 RS-3 RT-4 RT-4 | 27 NEAR WEST SIDE 27 HUMBOLDT PARK 27 HUMBOLDT PARK 27 HUMBOLDT PARK 27 HUMBOLDT PARK | Partially Verified Verified Unverified Unverified Unverified | 12/20/2018 |
| 17-07-327-014-0000 16-11-124-043-0000 16-11-211-007-0000 16-11-131-022-0000 16-11-131-043-0000 16-12-109-018-0000 16-11-124-007-0000 | 2011 W WASHINGTON BLVD 506 N MONTICELLO AVE 637 N TRUMBULL AVE 411 N RIDGEWAY AVE 416 N LAWNDALE AVE 428 N TROY 5T 549 N LAWNDALE AVE | Owned by City - Owned by City Y Owned by City - | RT-4 RS-3 RT-4 RT-4 RS-3 RT-4 | 27 NEAR WEST SIDE 27 HUMBOLDT PARK | Partially Verified Verified Unverified Unverified Unverified Unverified Verified | |
| 17-07-327-014-0000 16-11-124-043-0000 16-11-211-007-0000 16-11-131-022-0000 16-11-131-043-0000 16-12-109-018-0000 16-11-124-007-0000 16-11-104-029-0000 | 2011 W WASHINGTON BLVD 506 N MONTICELLO AVE 637 N TRUMBULL AVE 411 N RIDGEWAY AVE 416 N LAWNDALE AVE 428 N TROY ST 499 N LAWNDALE AVE 3738 W HURON ST | Owned by City - Owned by City Y Owned by City - | RT-4 RT-4 RS-3 RT-4 RT-4 RS-3 RT-4 RT-4 | 27 NEAR WEST SIDE 27 HUMBOLDT PARK | Partially Verified Verified Unverified Unverified Unverified Unverified Verified Unverified | |
| 17-07-327-014-0000 16-11-124-043-0000 16-11-211-007-0000 16-11-131-022-0000 16-11-131-043-0000 16-12-109-018-0000 16-11-104-029-0000 16-11-103-028-0000 | 2011 W WASHINGTON BLVD 506 N MONTICELLO AVE 637 N TRUMBULL AVE 411 N RIDGEWAY AVE 416 N LAWNDALE AVE 428 N TROY ST 549 N LAWNDALE AVE 3738 W HURON ST 726 N HAMLIN AVE | Owned by City - Owned by City Y Owned by City - | RT-4 RT-4 RS-3 RT-4 RT-4 RS-3 RT-4 RT-4 | 27 NEAR WEST SIDE 27 HUMBOLDT PARK | Partially Verified Verified Unverified Unverified Unverified Unverified Verified Unverified Unverified | |
| 17-07-327-014-0000 16-11-124-043-0000 16-11-211-007-0000 16-11-131-022-0000 16-11-131-043-0000 16-11-131-043-0000 16-11-124-007-0000 16-11-104-029-0000 16-11-103-028-0000 16-11-201-024-0000 | 2011 W WASHINGTON BLVD 506 N MONTICELLO AVE 637 N TRUMBULL AVE 411 N RIDGEWAY AVE 416 N LAWNDALE AVE 428 N TROY ST 549 N LAWNDALE AVE 3738 W HURON ST 726 N HAMLIN AVE 738 N ST LOUIS AVE | Owned by City - Owned by City Y Owned by City - | RT-4 RT-4 RS-3 RT-4 RT-4 RS-3 RT-4 RT-4 RT-4 RS-3 B3-1 RT-4 | 27 NEAR WEST SIDE 27 HUMBOLDT PARK | Partially Verified Verified Unverified Unverified Unverified Unverified Verified Verified Unverified Unverified Unverified Unverified Unverified Unverified Unverified Unverified | |
| 17-07-327-014-0000 16-11-124-043-0000 16-11-121-007-0000 16-11-131-022-0000 16-11-131-043-0000 16-11-131-043-0000 16-11-124-007-0000 16-11-104-029-0000 16-11-104-029-0000 16-11-201-024-0000 16-11-201-024-0000 16-11-104-104-0000 16-11-104-104-10000 16-11-107-01-10000000 16-11-107-01-000000000000000000000000000 | 2011 W WASHINGTON BLVD 506 N MONTICELLO AVE 637 N TRUMBULL AVE 411 N RIDGEWAY AVE 416 N LAWNDALE AVE 428 N TROY ST 549 N LAWNDALE AVE 3738 W HURON ST 726 N HAMLIN AVE 738 N ST LOUIS AVE 3501 W CHICAGO AVE 600 N CENTRAL PARK AVE 615 N KEDZIE AVE | Owned by City - | RT-4 RT-4 RS-3 RT-4 RT-4 RS-3 RT-4 RT-4 RS-3 B3-1 RT-4 C1-1 | 27 NEAR WEST SIDE 27 HUMBOLDT PARK | Partially Verified Verified Unverified Unverified Unverified Unverified Verified Verified Unverified Unverified Unverified Unverified Unverified Unverified Unverified Unverified | |
| 17-07-327-014-0000 16-11-124-043-0000 16-11-131-007-0000 16-11-131-043-0000 16-11-131-043-0000 16-11-131-043-0000 16-11-104-0000 16-11-104-029-0000 16-11-104-029-0000 16-11-101-009-0000 16-11-101-009-0000 16-11-101-009-0000 16-11-101-009-0000 16-11-101-001-00000 16-11-101-001-00000 16-11-101-001-0000000000 | 2011 W WASHINGTON BLVD 506 M MONTICELLO AVE 637 N TRUMBULL AVE 411 N RIDGEWAY AVE 416 N LAWNDALE AVE 428 N TROY ST 49 N LAWNDALE AVE 3738 W HURON ST 726 N HAMLIN AVE 3738 N ST LOUIS AVE 3501 W CHICAGO AVE 600 N CENTRAL PARK AVE 615 N KEDZIE AVE 619 N TROY ST | Owned by City - | RT-4 RT-4 RS-3 RT-4 RS-3 RT-4 RT-4 RT-4 RS-3 B3-1 RT-4 C1-1 RS-3 | 27 NEAR WEST SIDE 27 HUMBOLDT PARK | Partially Verified Verified Unverified | |
| 17-07-327-014-0000 16-11-124-043-0000 16-11-121-007-0000 16-11-131-022-0000 16-11-131-043-0000 16-11-104-029-0000 16-11-104-029-0000 16-11-104-029-0000 16-11-201-0024-0000 16-11-201-009-0000 16-11-101-001-00000 16-11-101-001-00000 16-11-101-001-00000 16-11-101-001-00000 16-11-111-001-00000 16-11-111-001-00000 16-11-111-001-00000 16-11-111-001-00000 | 2011 W WASHINGTON BLVD 506 N MONTICELLO AVE 637 N TRUMBULL AVE 411 N RIDGEWAY AVE 416 N LAWNDALE AVE 428 N TROY ST 549 N LAWNDALE AVE 3738 W HURON ST 726 N HAMLIN AVE 738 N ST LOUIS AVE 600 N CENTRAL PARK AVE 615 N KEDZIE AVE 619 N TROY ST 628 N RIDGEWAY AVE | Owned by City - | RT-4 RT-4 RS-3 RT-4 RT-4 RS-3 RT-4 RT-4 RS-3 B3-1 RT-4 C1-1 RS-3 RT-4 | 27 NEAR WEST SIDE 27 HUMBOLDT PARK | Partially Verified Verified Unverified Unverified Unverified Unverified Verified Unverified | |
| 17-07-327-014-0000 16-11-124-043-0000 16-11-121-007-0000 16-11-131-043-0000 16-11-131-043-0000 16-11-131-043-0000 16-11-131-043-0000 16-11-104-029-0000 16-11-104-029-0000 16-11-201-024-0000 16-11-201-009-0000 16-11-201-009-0000 16-11-104-103-0000 16-11-103-019-0000 16-11-103-019-0000 16-11-103-019-0000 16-11-108-012-0000 16-11-108-012-0000 | 2011 W WASHINGTON BLVD 506 N MONTICELLO AVE 637 N TRUMBULL AVE 411 N RIDGEWAY AVE 416 N LAWNDALE AVE 428 N TROY ST 549 N LAWNDALE AVE 3738 W HURON ST 726 N HAMILIN AVE 738 N ST LOUIS AVE 3501 W CHICAGO AVE 600 N CENTRAL PARK AVE 615 N KEDZIE AVE 619 N TROY ST 628 N RIDGEWAY AVE 525 N ALBANY AVE | Owned by City Y Owned by City Y Owned by City - | RT-4 RT-4 RS-3 RT-4 RS-3 RT-4 RT-4 RT-4 RS-3 B3-1 RT-4 C1-1 RS-3 RT-4 | 27 NEAR WEST SIDE 27 HUMBOLDT PARK | Partially Verified Verified Unverified Unverified Unverified Unverified Verified Unverified | - 9/1/1977 |
| 17-07-327-014-0000 16-11-124-043-0000 16-11-124-043-0000 16-11-131-022-0000 16-11-131-043-0000 16-11-131-043-0000 16-11-104-019-0000 16-11-104-029-0000 16-11-104-029-0000 16-11-101-024-0000 16-11-201-024-0000 16-11-101-01 | 2011 W WASHINGTON BLVD 506 N MONTICELLO AVE 637 N TRUMBULL AVE 411 N RIDGEWAY AVE 416 N LAWNDALE AVE 428 N TROY ST 549 N LAWNDALE AVE 3738 W HURON ST 726 N HAMLIN AVE 738 N ST LOUIS AVE 5501 W CHICAGO AVE 600 N CENTRAL PARK AVE 615 N KEDZIE AVE 619 N TROY ST 628 N RIDGEWAY AVE 525 N ALBANY AVE 2943 W FULTON ST | Owned by City - | RT-4 RT-4 RS-3 RT-4 RT-4 RS-3 RT-4 RT-4 RS-3 B3-1 RT-4 C1-1 RS-3 RT-4 RS-3 RT-4 | 27 NEAR WEST SIDE 27 HUMBOLDT PARK 27 HU | Partially Verified Verified Unverified Unverified Unverified Unverified Verified Unverified Verified Verified Verified | |
| 17-07-327-014-0000 16-11-124-043-0000 16-11-121-007-0000 16-11-131-022-0000 16-11-131-043-0000 16-11-134-007-0000 16-11-104-029-0000 16-11-104-029-0000 16-11-201-009-0000 16-11-201-009-0000 16-11-201-009-0000 16-11-103-018-0000 16-11-108-019-0000 16-11-1108-019-0000 16-11-108-019-0000 16-11-108-019-0000 16-11-108-019-0000 16-11-108-019-0000 16-11-108-019-0000 16-11-108-019-0000 16-11-108-019-0000 16-11-108-019-0000 16-11-108-019-00000 17-05-201-010-0000 | 2011 W WASHINGTON BLVD 506 N MONTICELLO AVE 637 N TRUMBULL AVE 411 N RIDGEWAY AVE 416 N LAWNDALE AVE 428 N TROY ST 549 N LAWNDALE AVE 3738 W HURON ST 726 N HAMLIN AVE 738 N ST LOUIS AVE 500 N CENTRAL PARK AVE 615 N KEDZIE AVE 619 N TROY ST 628 N RIDGEWAY AVE 525 N ALBANY AVE 2943 W FULTON ST | Owned by City - | RT-4 RT-4 RS-3 RT-4 RS-3 RT-4 RT-4 RS-3 B3-1 RT-4 C1-1 RS-3 RT-4 RS-3 RT-4 RS-3 | 27 NEAR WEST SIDE 27 HUMBOLDT PARK 27 HU | Partially Verified Verified Unverified Unverified Unverified Unverified Verified Unverified | 9/1/1977 |
| 17-07-327-014-0000 16-11-124-043-0000 16-11-121-007-0000 16-11-131-022-0000 16-11-131-043-0000 16-11-131-043-0000 16-11-131-043-0000 16-11-104-029-0000 16-11-104-029-0000 16-11-201-024-0000 16-11-201-024-0000 16-11-201-009-0000 16-12-103-019-0000 16-12-103-019-0000 16-12-103-019-0000 16-12-103-019-0000 16-12-103-019-0000 16-12-103-019-0000 16-12-103-019-0000 16-12-103-019-0000 16-13-104-010000 16-13-104-010000 16-13-104-0100000 17-05-201-010-00000 17-18-103-023-00000 | 2011 W WASHINGTON BLVD 506 N MONTICELLO AVE 637 N TRUMBULL AVE 411 N RIDGEWAY AVE 416 N LAWNIDALE AVE 428 N TROY ST 549 N LAWNIDALE AVE 7378 W HURON ST 726 N HAMILIN AVE 738 N ST LOUIS AVE 3501 W CHICAGO AVE 600 N CENTRAL PARK AVE 615 N KEDZIE AVE 619 N TROY ST 628 N RIDGEWAY AVE 525 N ALBANY AVE 2943 W FULTON ST 1220 N NORTH BRANCH ST 2059 W MADISON ST | Owned by City - | RT-4 RT-4 RT-4 RT-4 RT-4 RT-4 RT-4 RT-4 | 27 NEAR WEST SIDE 27 HUMBOLDT PARK 27 HAT PARK 27 HUMBOLDT PARK 27 HAT PARK 27 HUMBOLDT PARK 27 HAT PA | Partially Verified Verified Unverified Unverified Unverified Unverified Verified Unverified Verified Verified Verified Verified | - 9/1/1977 |
| 17-07-327-014-0000 16-11-124-043-0000 16-11-131-007-0000 16-11-131-043-0000 16-11-131-043-0000 16-11-131-043-0000 16-11-104-019-0000 16-11-104-029-0000 16-11-104-029-0000 16-11-101-024-0000 16-11-201-024-0000 16-11-201-009-0000 16-11-117-041-0000 16-12-103-019-0000 16-11-114-032-0000 16-12-103-019-0000 16-12-103-019-0000 16-12-103-019-0000 16-12-103-019-0000 16-12-103-019-0000 17-07-327-000000 17-07-327-020-0000 | 2011 W WASHINGTON BLVD 506 M MONTICELLO AVE 637 N TRUMBULL AVE 411 N RIDGEWAY AVE 416 N LAWNDALE AVE 428 N TROY ST 549 N LAWNDALE AVE 3738 W HURON ST 726 N HAMLIN AVE 738 N ST LOUIS AVE 5501 W CHICAGO AVE 600 N CENTRAL PARK AVE 615 N KEDZIE AVE 619 N TROY ST 628 N RIDGEWAY AVE 525 N ALBANY AVE 2943 W FULTON ST 1220 N NORTH BRANCH ST 2059 W MADISON ST 2059 W WADRISON ST 2054 W WARREN BLVD | Owned by City - | RT-4 RT-4 RS-3 RT-4 RT-4 RT-4 RT-4 RT-4 RT-4 RT-6 RT-1 RS-3 RS-1 RT-1 RS-3 RT-4 PMD 3 RT-4 PMD 3 RT-4 | 27 NEAR WEST SIDE 27 HUMBOLDT PARK 27 HU | Partially Verified Verified Unverified Unverified Unverified Unverified Verified Unverified Verified Partially Verified Partially Verified | 9/1/1977 |
| 17-07-327-014-0000 16-11-124-043-0000 16-11-124-043-0000 16-11-131-027-0000 16-11-131-043-0000 16-11-131-043-0000 16-11-104-029-0000 16-11-104-029-0000 16-11-104-029-0000 16-11-201-024-0000 16-11-201-024-0000 16-11-201-024-0000 16-11-117-041-0000 16-12-102-012-0000 16-11-114-032-0000 16-12-103-019-0000 16-12-103-019-0000 16-11-118-103-0000 17-18-103-023-0000 17-05-201-010-0000 17-18-103-023-0000 17-07-327-020-0000 17-18-103-023-0000 17-18-103-023-0000 17-18-103-023-0000 | 2011 W WASHINGTON BLVD 506 N MONTICELLO AVE 637 N TRUMBULL AVE 411 N RIDGEWAY AVE 416 N LAWNDALE AVE 428 N TROY ST 549 N LAWNDALE AVE 3738 W HURON ST 726 N HAMILIN AVE 738 N ST LOUIS AVE 615 N KEDZIE AVE 615 N KEDZIE AVE 619 N TROY ST 628 N RIDGEWAY AVE 525 N ALBANY AVE 2943 W FULTON ST 1220 N NORTH BRANCH ST 2054 W WARREN BLVD 2126 W MADISON ST | Owned by City - | RT-4 RT-4 RT-4 RT-4 RT-4 RT-4 RT-4 RT-4 | 27 NEAR WEST SIDE 27 HUMBOLDT PARK 27 HU | Partially Verified Verified Unverified Unverified Unverified Unverified Verified Unverified Verified Unverified Verified Partially Verified | 9/1/1977 |
| 17-07-327-014-0000 16-11-124-043-0000 16-11-131-007-0000 16-11-131-043-0000 16-11-131-043-0000 16-11-131-043-0000 16-11-104-019-0000 16-11-104-029-0000 16-11-104-029-0000 16-11-101-024-0000 16-11-201-024-0000 16-11-201-009-0000 16-11-117-041-0000 16-12-103-019-0000 16-11-114-032-0000 16-12-103-019-0000 16-12-103-019-0000 16-12-103-019-0000 16-12-103-019-0000 16-12-103-019-0000 17-07-327-000000 17-07-327-020-0000 | 2011 W WASHINGTON BLVD 506 M MONTICELLO AVE 637 N TRUMBULL AVE 411 N RIDGEWAY AVE 416 N LAWNDALE AVE 428 N TROY ST 549 N LAWNDALE AVE 3738 W HURON ST 726 N HAMLIN AVE 738 N ST LOUIS AVE 5501 W CHICAGO AVE 600 N CENTRAL PARK AVE 615 N KEDZIE AVE 619 N TROY ST 628 N RIDGEWAY AVE 525 N ALBANY AVE 2943 W FULTON ST 1220 N NORTH BRANCH ST 2059 W MADISON ST 2059 W WADRISON ST 2054 W WARREN BLVD | Owned by City - | RT-4 RT-4 RT-4 RT-4 RT-4 RT-4 RT-4 RT-4 | 27 NEAR WEST SIDE 27 HUMBOLDT PARK 27 HAST RORTH SIDE 27 NEAR WEST SIDE | Partially Verified Verified Unverified Unverified Unverified Unverified Verified Unverified Verified Partially Verified Partially Verified | 9/1/1977 |
| 17-07-327-014-0000 16-11-124-043-0000 16-11-1210-007-0000 16-11-131-043-0000 16-11-131-043-0000 16-11-131-043-0000 16-11-131-043-0000 16-11-104-029-0000 16-11-104-029-0000 16-11-201-024-0000 16-11-201-009-0000 16-11-201-009-0000 16-12-103-019-0000 16-12-103-019-0000 16-12-103-019-0000 16-12-103-019-0000 16-12-103-019-0000 16-17-018-018-018-018-018-018-018-018-018-018 | 2011 W WASHINGTON BLVD 506 N MONTICELLO AVE 637 N TRUMBULL AVE 411 N RIDGEWAY AVE 416 N LAWNIDALE AVE 428 N TROY ST 549 N LAWNIDALE AVE 3738 W HURON ST 726 N HAMILIN AVE 738 N ST LOUIS AVE 3501 W CHICAGO AVE 600 N CENTRAL PARK AVE 615 N KEDZIE AVE 619 N TROY ST 628 N RIDGEWAY AVE 525 N ALBANY AVE 2943 W FULTON ST 1220 N NORTH BRANCH ST 2059 W MADISON ST 2054 W HAMILIN AVE | Owned by City - | RT-4 RT-4 RT-4 RT-4 RT-4 RT-4 RT-4 RT-4 | 27 NEAR WEST SIDE 27 HUMBOLDT PARK 27 HU | Partially Verified Verified Unverified Unverified Unverified Unverified Verified Unverified Verified | 9/1/1977 |
| 17-07-327-014-0000 16-11-124-043-0000 16-11-121-007-0000 16-11-131-022-0000 16-11-131-043-0000 16-11-131-043-0000 16-11-104-029-0000 16-11-104-029-0000 16-11-104-029-0000 16-11-104-029-0000 16-11-101-024-0000 16-11-101-009-0000 16-11-101-009-0000 16-11-114-032-0000 16-12-102-011-00000 16-11-114-032-0000 16-12-108-011-00000 16-12-108-011-00000 17-18-103-023-00000 17-18-103-023-00000 17-18-103-023-00000 17-18-103-023-00000 17-18-103-023-00000 17-18-103-023-00000 17-18-103-023-00000 17-18-103-023-00000 17-18-103-023-00000 17-18-103-023-00000 17-18-103-023-00000 17-18-103-023-00000 17-18-103-023-00000 17-18-103-023-00000 17-18-103-023-0000000000000000000000000000000 | 2011 W WASHINGTON BLVD 506 N MONTICELLO AVE 637 N TRUMBULL AVE 411 N RIDGEWAY AVE 416 N LAWNDALE AVE 428 N TROY ST 549 N LAWNDALE AVE 738 N HAWNDALE AVE 738 N HAWNDALE AVE 738 N ST LOUIS AVE 600 N CENTRAL PARK AVE 615 N KEDZIE AVE 619 N TROY ST 628 N RIDGEWAY AVE 525 N ALBANY AVE 9243 W FULTON ST 1220 N NORTH BRANCH ST 2054 W WADREN BLVD 2126 W MADISON ST 954 N HAMLIN AVE 939 N DRAKE AVE | Owned by City - | RT-4 RT-4 RT-4 RT-4 RT-4 RT-4 RT-4 RT-4 | 27 NEAR WEST SIDE 27 HUMBOLDT PARK 27 NEAR WEST SIDE 27 NEAR WEST SIDE 27 NEAR WEST SIDE 27 HUMBOLDT PARK | Partially Verified Verified Unverified Unverified Unverified Unverified Verified Unverified Verified Verified Verified Verified Verified Unverified Unverified Unverified Unverified Unverified Unverified Unverified Verified Verified Partially Verified Partially Verified Unverified Unverified | 9/1/1977 |
| 17-07-327-014-0000 16-11-124-043-0000 16-11-121-007-0000 16-11-131-022-0000 16-11-131-023-0000 16-11-131-043-0000 16-11-104-029-0000 16-11-104-029-0000 16-11-104-029-0000 16-11-201-024-0000 16-11-201-024-0000 16-11-201-024-0000 16-11-103-019-0000 16-11-111-041-0000 16-11-114-032-0000 16-11-114-032-0000 16-11-114-032-0000 16-11-118-103-0000 17-07-327-020-0000 17-18-103-023-0000 17-07-327-020-0000 17-18-103-049-0000 16-02-310-018-0000 16-02-310-018-0000 16-02-416-007-0000 16-13-111-023-0000 | 2011 W WASHINGTON BLVD 506 N MONTICELLO AVE 637 N TRUMBULL AVE 411 N RIDGEWAY AVE 416 N LAWNDALE AVE 428 N TROY ST 549 N LAWNDALE AVE 3738 W HURON ST 726 N HAMILIN AVE 738 N ST LOUIS AVE 3501 W CHICAGO AVE 615 N KEDZIE AVE 619 N TROY ST 628 N RIDGEWAY AVE 525 N ALBANY AVE 2943 W FULTON ST 1220 N NORTH BRANCH ST 2054 W WARREN BLVD 2126 W MADISON ST 2054 W HAMILIN AVE 939 N DRAKE AVE 2842 W ADAMS ST | Owned by City - | RT-4 RT-4 RT-4 RT-4 RT-4 RT-4 RT-4 RT-4 | 27 NEAR WEST SIDE 27 HUMBOLDT PARK 27 HEAR WEST SIDE 27 NEAR WEST SIDE 27 NEAR WEST SIDE 27 NEAR WEST SIDE 27 HUMBOLDT PARK 27 EAST GARFIELD PARK 27 EAST GARFIELD PARK | Partially Verified Verified Unverified Unverified Unverified Unverified Verified Unverified Unverified Unverified Unverified Unverified Unverified Unverified Unverified Unverified Verified Unverified Verified Verified Unverified Verified Unverified Verified Unverified Unverified Verified | 9/1/1977 |
| 17-07-327-014-0000 16-11-124-043-0000 16-11-124-043-0000 16-11-131-043-0000 16-11-131-043-0000 16-11-131-043-0000 16-11-131-043-0000 16-11-104-029-0000 16-11-104-029-0000 16-11-201-009-0000 16-11-201-009-0000 16-11-201-009-0000 16-12-103-019-0000 16-12-103-019-0000 16-12-103-019-0000 16-12-103-019-0000 16-12-103-019-0000 17-05-201-010-0000 17-18-103-023-0000 17-07-327-020-0000 17-18-103-023-0000 17-08-101-00000 16-02-320-018-0000 16-02-320-018-0000 16-02-320-018-0000 16-03-11-11-03-00000 16-03-11-11-03-00000 16-13-11-10-03-00000 16-13-11-10-03-00000 16-13-11-10-03-00000 16-13-11-10-03-00000 | 2011 W WASHINGTON BLVD 506 N MONTICELLO AVE 637 N TRUMBULL AVE 411 N RIDGEWAY AVE 416 N LAWNIDALE AVE 428 N TROY ST 549 N LAWNIDALE AVE 3738 W HURON ST 726 N HAMILIN AVE 738 N ST LOUIS AVE 3501 W CHICAGO AVE 600 N CENTRAL PARK AVE 615 N KEDZIE AVE 619 N TROY ST 628 N RIDGEWAY AVE 525 N ALBANY AVE 2943 W FULTON ST 1220 N NORTH BRANCH ST 2059 W MADISON ST 2054 W WARREN BLVD 2126 W MADISON ST 954 N HAMILIN AVE 939 N DRAKE AVE 8482 W ADAMS ST 2945 W JACKSON BLVD | Owned by City Y Owned by City Y Owned by City - | RT-4 RT-4 RT-4 RT-4 RT-4 RT-4 RT-4 RT-4 | 27 NEAR WEST SIDE 27 HUMBOLDT PARK 27 HOMBOLDT PARK 27 HOMBOLDT PARK 27 NEAR WEST SIDE 27 NEAR WEST SIDE 27 NEAR WEST SIDE 27 NEAR WEST SIDE 27 HUMBOLDT PARK 27 HAMBOLDT PARK 2 | Partially Verified Verified Unverified Verified | 9/1/1977 |
| 17-07-327-014-0000 16-11-124-043-0000 16-11-124-043-0000 16-11-131-022-0000 16-11-131-043-0000 16-11-131-043-0000 16-11-131-043-0000 16-11-104-029-0000 16-11-104-029-0000 16-11-201-009-0000 16-11-201-009-0000 16-11-201-009-0000 16-12-103-019-0000 16-12-103-019-0000 16-12-103-019-0000 16-12-103-019-0000 16-12-103-019-0000 16-13-103-009-0000 17-07-327-020-0000 17-05-201-010-0000 17-08-103-009-0000 16-02-320-018-0000 16-02-320-018-0000 16-03-103-008-0000 16-13-103-008-0000 16-13-103-008-0000 16-13-103-008-0000 16-13-103-008-0000 16-13-103-008-0000 16-13-103-008-0000 16-13-103-008-0000 16-13-103-008-0000 | 2011 W WASHINGTON BLVD 506 N MONTICELLO AVE 637 N TRUMBULL AVE 411 N RIDGEWAY AVE 416 N LAWNIDALE AVE 428 N TROY ST 549 N LAWNIDALE AVE 3738 W HURON ST 726 N HAMILIN AVE 738 N ST LOUIS AVE 3501 W CHICAGO AVE 600 N CENTRAL PARK AVE 615 N KEDZIE AVE 619 N TROY ST 628 N RIDGEWAY AVE 525 N ALBANY AVE 2943 W FULTON ST 2059 W MADISON ST 2054 W WARREN BLVD 2126 W MADISON ST 2954 N HAMILIN AVE 939 N DRAKE AVE 8842 W ADAMS ST 2945 W MADISON ST 2929 W MADISON ST 2929 W MADISON ST 2927 W MADISON ST | Owned by City Y Owned by City Y Owned by City - | RT-4 RT-4 RT-4 RT-4 RT-4 RT-4 RT-4 RT-4 | 27 NEAR WEST SIDE 27 HUMBOLDT PARK 27 HOMROLDT PARK 27 HOMROLDT PARK 27 NEAR WEST SIDE 27 HUMBOLDT PARK 27 HUMBOLDT PARK 27 HAST GARFIELD PARK 27 EAST GARFIELD PARK 27 EA | Partially Verified Verified Unverified Verified Verified Verified Verified Verified Unverified | 9/1/1977 |
| 17-07-327-014-0000 16-11-124-043-0000 16-11-124-043-0000 16-11-131-022-0000 16-11-131-043-0000 16-11-131-043-0000 16-11-104-029-0000 16-11-104-029-0000 16-11-104-029-0000 16-11-201-024-0000 16-11-201-024-0000 16-11-201-024-0000 16-11-103-019-0000 16-11-103-019-0000 16-11-103-019-0000 16-11-103-019-0000 16-11-103-019-0000 17-18-103-0000 17-07-327-020-0000 17-18-103-023-0000 17-07-327-020-0000 16-13-110-049-0000 16-13-110-049-0000 16-13-111-03-0000 16-13-111-03-0000 16-13-111-03-0000 16-13-110-000000 16-13-110-000000000000000000000000000000 | 2011 W WASHINGTON BLVD 506 M MONTICELLO AVE 637 N TRUMBULL AVE 411 N RIDGEWAY AVE 416 N LAWNDALE AVE 428 N TROY ST 549 N LAWNDALE AVE 3738 W HURON ST 726 N HAMLIN AVE 738 N ST LOUIS AVE 63501 W CHICAGO AVE 600 N CENTRAL PARK AVE 615 N KEDZIE AVE 619 N TROY ST 628 N RIDGEWAY AVE 525 N ALBANY AVE 525 N ALBANY AVE 526 N ALBANY AVE 527 N WADISON ST 10204 W WARREN BLVD 2126 W MADISON ST 939 N DRAKE AVE 2842 W ADAMS ST 2945 W JACKSON BLVD 2929 W MADISON ST | Owned by City - | RT-4 RT-4 RT-4 RS-3 RT-4 RT-4 RS-3 RT-4 RT-4 RS-3 B3-1 RT-4 RS-3 RT-4 PMD 3 B1-3 RT-4 B1-3 RS-3 RS-3 RT-4 RT-4 RT-3 RS-3 RT-4 RT-4 RT-2 RT-4 RT-3 RS-3 RT-4 RT-4 RT-3 RS-3 RT-4 RT-4 RT-4 RT-4 RT-4 RT-4 RT-4 RT-4 | 27 NEAR WEST SIDE 27 HUMBOLDT PARK 27 HEAR WEST SIDE 27 NEAR WEST SIDE 27 NEAR WEST SIDE 27 HUMBOLDT PARK 27 HUMBOLDT PARK 27 HUMBOLDT PARK 27 EAST GARFIELD PARK | Partially Verified Verified Unverified Unverified Unverified Unverified Verified Unverified Verified Verified Verified Verified Verified Verified Verified Verified Verified Unverified Verified Unverified Verified Verified Unverified | 9/1/1977 |
| 17-07-327-014-0000 16-11-124-043-0000 16-11-124-043-0000 16-11-131-022-0000 16-11-131-022-0000 16-11-131-043-0000 16-11-131-043-0000 16-11-104-029-0000 16-11-104-029-0000 16-11-201-024-0000 16-11-201-024-0000 16-11-201-024-0000 16-11-201-024-0000 16-11-103-019-0000 16-11-103-019-0000 16-11-103-019-0000 16-11-103-019-0000 16-11-114-032-0000 16-11-114-032-0000 17-18-103-0000 17-18-103-0000 17-18-103-0000 16-13-103-0000 16-13-110-0000 16-13-110-00000 16-13-110-00000 16-13-110-00000 16-13-110-00000 16-13-103-00000 16-13-103-0000000 16-13-103-000000000000000000000000000000 | 2011 W WASHINGTON BLVD 506 N MONTICELLO AVE 637 N TRUMBULL AVE 411 N RIDGEWAY AVE 416 N LAWNDALE AVE 428 N TROY ST 549 N LAWNDALE AVE 3738 W HURON ST 726 N HAMILIN AVE 738 N ST LOUIS AVE 615 N KEDZIE AVE 619 N TROY ST 628 N RIDGEWAY AVE 525 N ALBANY AVE 2943 W FULTON ST 1220 N NORTH BRANCH ST 2054 W WARREN BLVD 2126 W MADISON ST 2954 W HAMILIN AVE 2842 W JACKSON BLVD 2929 W MADISON ST 2954 W JACKSON BLVD 2929 W MADISON ST 2925 W MADISON ST 2927 W MADISON ST 2925 W MADISON ST | Owned by City - | RT-4 RT-4 RT-4 RT-4 RT-4 RT-4 RS-3 RT-4 RT-4 RS-3 B3-1 RT-4 C1-1 RS-3 RT-4 RS-3 RT-4 RS-3 RT-4 RS-3 RT-4 RT-4 C1-1 RS-3 RT-4 RT-4 C1-2 C1-2 RT-4 RT-4 RT-4 RT-4 RT-4 RT-4 RT-4 RT-4 | 27 NEAR WEST SIDE 27 HUMBOLDT PARK 27 EAST GARTIELD PARK 27 EAST GARTIELD PARK 27 HUMBOLDT PARK 27 EAST GARTIELD PARK 28 EAST GARTIELD PARK 29 EAST GARTIELD PARK 29 EAST GARTIELD PARK 20 EAST GARTIELD PARK 20 EAST GARTIELD PARK 20 EAST | Partially Verified Verified Unverified Verified Unverified Verified Verified Verified Verified Unverified | 9/1/1977 |
| 17-07-327-014-0000 16-11-124-043-0000 16-11-124-043-0000 16-11-131-043-0000 16-11-131-043-0000 16-11-131-043-0000 16-11-131-043-0000 16-11-104-029-0000 16-11-104-029-0000 16-11-201-009-0000 16-11-201-009-0000 16-11-201-009-0000 16-12-103-019-0000 16-12-103-019-0000 16-12-103-019-0000 16-12-103-019-0000 16-12-103-019-0000 16-12-103-019-0000 16-12-104-0000 17-05-201-010-0000 17-05-201-010-0000 17-05-201-010-0000 17-05-201-010-0000 16-13-110-00000 16-02-320-018-0000 16-02-320-018-0000 16-13-110-00000 16-13-110-00000 16-13-110-000000 16-13-103-009-0000 16-13-103-009-0000 16-13-103-009-0000 16-13-103-009-0000 16-13-103-009-0000 16-13-103-000000 16-13-103-0000000 16-13-103-00000000 16-13-103-000000000000000000000000000000 | 2011 W WASHINGTON BLVD 506 N MONTICELLO AVE 637 N TRUMBULL AVE 411 N RIDGEWAY AVE 416 N LAWNIDALE AVE 428 N TROY ST 549 N LAWNIDALE AVE 3738 W HURON ST 726 N HAMILIN AVE 738 N ST LOUIS AVE 6301 N CHITARL PARK AVE 615 N KEDZIE AVE 619 N TROY ST 628 N RIDGEWAY AVE 525 N ALBANY AVE 2943 W FULTON ST 2059 W MADISON ST 2054 W WARREN BLVD 2126 W MADISON ST 939 N DRAKE AVE 842 W ADAMS ST 2945 W JACKSON BLVD 2929 W MADISON ST 2927 W MADISON ST 2925 W MADISON ST | Owned by City | RT-4 RT-4 RT-4 RT-4 RT-4 RT-4 RT-4 RT-4 | 27 NEAR WEST SIDE 27 HUMBOLDT PARK 27 EAST GARFIELD PARK 27 NEAR WEST SIDE 27 NEAR WEST SIDE 27 NEAR WEST SIDE 27 HUMBOLDT PARK 27 HUMBOLDT PARK 27 HAST GARFIELD PARK 27 EAST GARFIELD PARK 27 NEAR WEST SIDE 27 REAR GARFIELD PARK 27 NEAR WEST SIDE | Partially Verified Verified Unverified Verified Verified Verified Verified Unverified | 9/1/1977 |
| 17-07-327-014-0000 16-11-124-043-0000 16-11-121-007-0000 16-11-131-022-0000 16-11-131-022-0000 16-11-131-023-0000 16-11-103-028-0000 16-11-103-028-0000 16-11-103-028-0000 16-11-101-009-0000 16-11-101-009-0000 16-11-117-041-0000 16-11-101-009-0000 16-11-117-041-0000 16-11-118-103-0000 16-11-118-103-0000 16-11-118-103-00000 16-11-118-103-00000 17-18-103-000000 17-18-103-00000000000000000000000000000000 | 2011 W WASHINGTON BLVD 506 M MONTICELLO AVE 637 N TRUMBULL AVE 411 N RIDGEWAY AVE 416 N LAWNDALE AVE 428 N TROY ST 549 N LAWNDALE AVE 3738 W HURON ST 726 N HAMLIN AVE 738 N ST LOUIS AVE 610 N CENTRAL PARK AVE 615 N KEDZIE AVE 619 N TROY ST 628 N RIDGEWAY AVE 525 N ALBANY AVE 525 N ALBANY AVE 526 N ALBANY AVE 527 N WADISON ST 5284 W AMREN BLVD 5216 W MADISON ST 5294 W MADISON ST 5294 W MADISON ST 5294 W ADISON ST 5295 W MADISON ST 5292 W MADISON ST 5292 W MADISON ST 5292 W MADISON ST 5292 W MADISON ST 5293 W DARKE AVE 5292 W MADISON ST 5292 S W MADISON ST 5293 W DARKE AVE 5284 W WADKEN BLVD 5295 W MADISON ST 5292 W MADISON ST 5292 S W MADISON ST 5292 W MAREN BLVD 5253 W WARREN BLVD 5255 W WARDISON ST | Owned by City - | RT-4 RT-4 RT-4 RT-4 RT-4 RT-4 RS-3 RT-4 RT-4 RS-3 B3-1 RT-4 RS-3 RT-4 RS-3 RT-4 RS-3 RT-4 RS-3 RT-4 RS-3 RT-4 RT-4 RS-3 RT-4 RT-2 RT-4 RT-4 RT-4 RT-4 RT-4 RT-4 RT-4 RT-4 | 27 NEAR WEST SIDE 27 HUMBOLDT PARK 27 HOMBOLDT PARK 27 NEAR WEST SIDE 27 NEAR WEST SIDE 27 NEAR WEST SIDE 27 HUMBOLDT PARK 27 EAST GARFIELD PARK 27 EAST G | Partially Verified Verified Unverified Unverified Unverified Unverified Unverified Verified Unverified Verified Verified Verified Verified Verified Verified Verified Unverified | 9/1/1977 |
| 17-07-327-014-0000 16-11-124-043-0000 16-11-124-043-0000 16-11-131-022-0000 16-11-131-022-0000 16-11-131-043-0000 16-11-131-043-0000 16-11-104-029-0000 16-11-104-029-0000 16-11-201-024-0000 16-11-201-024-0000 16-11-201-024-0000 16-11-104-019-0000 16-11-104-019-0000 16-11-103-019-0000 16-11-103-019-0000 16-11-114-032-0000 16-11-114-032-0000 17-18-103-0010-0000 17-18-103-0010-0000 17-18-103-0010-0000 17-18-103-0010-0000 16-13-110-00000 16-13-110-00000 16-13-110-00000 16-13-103-009-0000 16-13-103-009-0000 16-13-103-009-0000 16-13-110-00000 16-13-110-00000 16-13-110-000000 16-13-110-000000 16-13-110-000000 16-13-110-000000 16-13-110-000000 16-13-110-0000000 16-13-110-0000000 16-13-110-000000000000000000000000000000 | 2011 W WASHINGTON BLVD 506 N MONTICELLO AVE 637 N TRUMBULL AVE 411 N RIDGEWAY AVE 416 N LAWNDALE AVE 428 N TROY ST 549 N LAWNDALE AVE 3738 W HURON ST 726 N HAMILIN AVE 738 N ST LOUIS AVE 615 N KEDZIE AVE 619 N TROY ST 628 N RIDGEWAY AVE 525 N ALBANY AVE 2243 W FULTON ST 1220 N NORTH BRANCH ST 2054 W WARREN BLVD 2126 W MADISON ST 2054 W WARREN BLVD 2126 W MADISON ST 2945 W JACKSON BLVD 2929 W MADISON ST 2929 SW MADISON ST 2929 SW MADISON ST 2925 W MADISON ST 2555 W MADISON ST 2555 W MADISON ST 2555 W MADISON ST | Owned by City | RT-4 RT-4 RT-4 RT-4 RT-4 RT-4 RS-3 RT-4 RT-4 RS-3 B3-1 RT-4 RS-3 RT-4 RS-3 RT-4 RS-3 RT-4 RS-3 RT-4 RS-3 RT-4 RT-1 RS-3 RT-4 RT-1 RS-3 RT-1 RS-3 RT-1 RS-3 RT-1 RT-1 RS-3 RT-1 RT-1 RS-3 RT-1 RT-1 RS-3 RT-1 RT-1 RT-1 RT-1 RT-1 RT-1 RT-1 RT-1 | 27 NEAR WEST SIDE 27 HUMBOLDT PARK 27 HEAR WEST SIDE 27 NEAR WEST SIDE 27 NEAR WEST SIDE 27 HUMBOLDT PARK 27 EAST GARFIELD PARK 27 NEAR WEST SIDE 27 NEAR WEST SIDE 27 NEAR WEST SIDE 27 NEAR WEST SIDE | Partially Verified Verified Unverified Verified Verified Verified Verified Unverified | 9/1/1977 |
| 17-07-327-014-0000 16-11-124-043-0000 16-11-124-007-0000 16-11-131-022-0000 16-11-131-023-0000 16-11-131-043-0000 16-11-104-029-0000 16-11-104-029-0000 16-11-104-029-0000 16-11-104-029-0000 16-11-104-009-0000 16-11-104-009-0000 16-11-104-009-0000 16-11-102-012-0000 16-12-102-011-00000 16-12-102-011-00000 16-12-103-011-00000 16-12-103-011-00000 17-18-103-023-00000 17-18-103-023-00000 17-18-103-023-00000 17-18-103-003-00000 16-13-111-023-00000 16-13-111-023-00000 16-13-111-023-00000 16-13-111-03-000000 16-13-103-003-00000 16-13-103-003-00000 16-13-103-003-00000 16-13-103-003-00000 16-13-103-003-00000 16-13-103-003-00000 16-13-103-003-00000 16-13-103-003-00000 16-13-103-003-00000 16-13-103-003-00000 16-13-103-003-00000 16-13-103-003-00000 16-13-103-003-00000 16-13-103-003-00000 16-13-103-003-00000 16-13-103-003-00000 16-13-103-003-00000 16-13-103-003-00000 16-13-103-003-00000 16-13-103-003-00000 16-13-103-003-00000 16-13-103-003-00000 16-13-103-003-00000 16-13-103-003-00000 16-13-103-003-00000 16-13-103-003-00000 16-13-103-003-00000 16-13-103-003-00000 16-13-103-003-00000 16-13-103-003-00000 16-13-103-003-00000 16-13-103-003-00000 16-13-103-003-00000 16-13-103-003-00000 16-13-103-003-00000 16-13-103-003-00000 16-13-103-003-00000 16-13-103-003-00000 16-13-103-003-00000 | 2011 W WASHINGTON BLVD 506 M MONTICELLO AVE 637 N TRUMBULL AVE 411 N RIDGEWAY AVE 416 N LAWNDALE AVE 428 N TROY ST 549 N LAWNDALE AVE 738 N HAWNDALE AVE 738 N HAWNDALE AVE 738 N ST LOUIS AVE 600 N CENTRAL PARK AVE 615 N KEDZIE AVE 619 N TROY ST 628 N RIDGEWAY AVE 525 N ALBANY AVE 2933 W FULTON ST 1220 N NORTH BRANCH ST 2059 W MADISON ST 2054 W WARREN BLVD 2126 W MADISON ST 2937 W MADISON ST 2927 W MADISON ST 2938 W WARREN BLVD 127 S SACRAMENTO BLVD 1449 W MARREN BLVD 127 S SACRAMENTO BLVD 1449 W MONROE ST 2555 W MADISON ST 2533 W MADISON ST 2533 W MADISON ST | Owned by City | RT-4 RT-4 RT-4 RT-4 RT-4 RS-3 RT-4 RT-4 RT-4 RS-3 RT-4 RT-4 C1-1 RS-3 RT-4 PMD 3 RT-4 PMD 3 RT-4 PMD 3 RT-4 RS-3 RT-4 RS-3 RT-4 RT-4 RS-3 RT-4 RT-4 RT-4 RT-4 RT-4 RT-4 RT-4 RT-4 | 27 NEAR WEST SIDE 27 HUMBOLDT PARK 27 HAST SIDE 27 NEAR WEST SIDE 27 NEAR WEST SIDE 27 NEAR WEST SIDE 27 HUMBOLDT PARK 27 EAST GARFIELD PARK 27 NEAR WEST SIDE 27 NEAR W | Partially Verified Verified Unverified | 9/1/1977 |
| 17-07-327-014-0000 16-11-124-043-0000 16-11-121-007-0000 16-11-131-022-0000 16-11-131-022-0000 16-11-131-023-0000 16-11-103-028-0000 16-11-103-028-0000 16-11-103-028-0000 16-11-201-009-0000 16-11-201-009-0000 16-11-102-012-0000 16-11-103-028-0000 16-11-103-028-0000 16-11-103-028-0000 16-11-103-00000 16-11-114-032-0000 16-11-108-012-0000 16-11-114-032-0000 16-11-114-032-0000 17-18-103-023-0000 17-18-103-023-0000 17-18-103-03-0000 16-13-111-03-0000 16-13-111-03-00000 16-13-111-03-00000 16-13-111-03-00000 16-13-111-03-000000 16-13-111-03-0000000 16-13-103-001-00000 16-13-103-001-00000 16-13-103-001-00000 16-13-103-001-00000 16-13-103-001-00000 16-13-103-001-00000 16-13-103-001-00000 16-13-103-001-00000 16-13-103-001-00000 16-13-103-001-00000 16-13-103-001-00000 16-13-103-001-00000 16-13-103-001-00000 16-13-103-001-00000 16-13-103-001-00000 16-13-103-001-00000 16-13-103-001-00000 16-13-202-00000000 16-13-202-00000000000000000000000000000000 | 2011 W WASHINGTON BLVD 506 M MONTICELLO AVE 637 N TRUMBULL AVE 411 N RIDGEWAY AVE 416 N LAWNDALE AVE 428 N TROY ST 549 N LAWNDALE AVE 738 W HURON ST 726 N HAMLIN AVE 738 N ST LOUIS AVE 600 N CENTRAL PARK AVE 615 N KEDZIE AVE 619 N TROY ST 628 N RIDGEWAY AVE 525 N ALBANY AVE 525 N ALBANY AVE 526 N ALBANY AVE 527 N WADISON ST 528 W MADISON ST 5294 W WADISON ST 5294 W MADISON ST 5294 W ADAMS ST 5294 W ADAMS ST 5295 W MADISON ST 5292 W MADISON ST 5292 W MADISON ST 5292 W MADISON ST 5292 W MADISON ST 5293 W MADISON ST 5292 W MADISON ST 5293 W MADISON ST 5293 W WADISON ST 5295 W MADISON ST 52533 W WARREN BLVD 127 S SACRAMENTO BLVD 12855 W LAKE ST 2432 W MADISON ST | Owned by City - | RT-4 RT-4 RT-4 RS-3 RT-4 RT-4 RS-3 RT-4 RT-4 RS-3 RT-4 C1-1 RS-3 RT-4 RT-4 RS-3 RT-4 RT-4 RT-4 RT-4 RT-4 RT-4 RT-4 RT-4 | 27 NEAR WEST SIDE 27 HUMBOLDT PARK 27 NEAR WEST SIDE 27 NEAR WEST SIDE 27 NEAR WEST SIDE 27 HUMBOLDT PARK 27 EAST GARFIELD PARK 27 NEAR WEST SIDE | Partially Verified Verified Unverified | 9/1/1977 |
| 17-07-327-014-0000 16-11-124-043-0000 16-11-124-043-0000 16-11-131-022-0000 16-11-131-022-0000 16-11-131-043-0000 16-11-134-043-0000 16-11-104-029-0000 16-11-104-029-0000 16-11-201-024-0000 16-11-201-024-0000 16-11-201-024-0000 16-11-201-024-0000 16-11-103-019-0000 16-11-103-019-0000 16-11-103-019-0000 16-11-103-019-0000 16-11-103-019-0000 17-18-103-0000 17-18-103-0000 17-18-103-0000 17-18-103-0000 16-13-103-0000 16-13-103-0000 16-13-103-00000 16-13-103-00000 16-13-103-00000 16-13-103-00000 16-13-103-000000 16-13-103-009-0000 16-13-103-009-0000 16-13-103-009-0000 16-13-103-009-0000 16-13-103-009-0000 16-13-103-009-0000 16-13-103-009-0000 16-13-103-009-0000 16-13-103-009-0000 16-13-103-009-0000 16-13-103-009-0000 16-13-103-009-0000 16-13-103-009-0000 16-13-103-009-0000 16-13-103-009-0000 16-13-103-009-0000 16-13-103-009-0000 16-13-103-009-0000 16-13-103-009-0000 16-13-103-009-0000 16-13-103-009-0000 16-13-103-009-0000 16-13-103-009-0000 16-13-103-009-0000 16-13-103-009-0000 16-13-103-009-0000 16-13-103-009-0000 16-13-103-009-0000 | 2011 W WASHINGTON BLVD 506 N MONTICELLO AVE 637 N TRUMBULL AVE 411 N RIDGEWAY AVE 416 N LAWNDALE AVE 428 N TROY ST 549 N LAWNDALE AVE 3738 W HURON ST 726 N HAMILIN AVE 738 N ST LOUIS AVE 3501 W CHICAGO AVE 615 N KEDZIE AVE 619 N TROY ST 628 N RIDGEWAY AVE 225 N ALBANY AVE 2243 W FULTON ST 1220 N NORTH BRANCH ST 2059 W MADISON ST 2054 W WARREN BLVD 2126 W MADISON ST 2945 W JACKSON BLVD 2929 W MADISON ST 2927 W MADISON ST 2927 W MADISON ST 2927 W MADISON ST 2928 W MADISON ST 2928 W MADISON ST 2928 W MADISON ST 2929 W MADISON ST 2929 W MADISON ST 2929 W MADISON ST 2925 W MADISON ST 2553 W MADISON ST 2855 W LAKE ST 2432 W MADISON ST | Owned by City | RT-4 RT-4 RT-4 RT-4 RT-4 RT-4 RT-4 RT-4 | 27 NEAR WEST SIDE 27 HUMBOLDT PARK 27 EAST GARTIELD PARK 27 HUMBOLDT PARK 27 HUMBOLDT PARK 27 HUMBOLDT PARK 27 TEAST GARRIELD PARK 27 EAST GARRIELD PARK 27 NEAR WEST SIDE 27 EAST GARRIELD PARK 27 NEAR WEST SIDE 27 NEAR WEST SIDE 27 EAST GARRIELD PARK 27 NEAR WEST | Partially Verified Verified Unverified Verified Unverified | 9/1/1977 |
| 17-07-327-014-0000 16-11-124-043-0000 16-11-121-007-0000 16-11-131-022-0000 16-11-131-023-0000 16-11-131-043-0000 16-11-104-029-0000 16-11-104-029-0000 16-11-104-029-0000 16-11-104-029-0000 16-11-104-009-0000 16-11-101-009-0000 16-11-101-009-0000 16-11-102-012-00000 16-11-103-019-0000 16-11-104-019-00000 16-11-104-019-00000 17-18-103-003-00000 17-18-103-003-00000 17-18-103-003-00000 17-18-103-003-00000 18-13-111-003-00000 16-13-111-003-00000 16-13-111-003-00000 16-13-111-003-00000 16-13-111-003-00000 16-13-111-003-00000 16-13-111-003-00000 16-13-111-003-00000 16-13-103-009-00000 16-13-103-009-00000 16-13-103-009-00000 16-13-202-004-00000 16-13-202-004-00000 16-13-202-004-00000 16-13-202-004-00000 16-13-202-004-00000 16-13-202-0000000 16-13-202-0000000 16-13-202-0000000 16-13-202-0000000 16-13-202-0000000 16-13-202-0000000 16-13-202-0000000 16-13-202-0000000 16-13-202-00000000000000000000000000000000 | 2011 W WASHINGTON BLVD 506 M MONTICELLO AVE 637 N TRUMBULL AVE 411 N RIDGEWAY AVE 416 N LAWNDALE AVE 428 N TROY ST 549 N LAWNDALE AVE 3738 W HURON ST 726 N HAMLIN AVE 738 N ST LOUIS AVE 600 N CENTRAL PARK AVE 615 N KEDZIE AVE 619 N TROY ST 628 N RIDGEWAY AVE 525 N ALBANY AVE 525 N ALBANY AVE 526 N WADISON ST 1220 N NORTH BRANCH ST 12054 W WADREN BLVD 1216 W MADISON ST 954 N HAMLIN AVE 939 N DRAKE AVE 2842 W ADAMS ST 2927 W MADISON ST 2927 W MADISON ST 2927 W MADISON ST 2928 W MADISON ST 2927 W MADISON ST 2938 N DRAKE AVE 2842 W ADAMS ST 2927 W MADISON ST 2925 W MADISON ST 2925 W MADISON ST 2925 W MADISON ST 2555 W MADISON ST 2553 W WARREN BLVD 127 S SACRAMENTO BLVD 149 W MONROE ST 2555 W MADISON ST 2533 W MADISON ST 2533 W MADISON ST 2533 W MADISON ST 2555 W MADISON ST 2553 W MADISON ST 2555 W RANDISON ST 2555 W MADISON ST 2555 W RANDISON ST 2555 W RANDISON ST 2555 W MADISON ST 2555 W RANDISON ST 2555 W RANDISON ST 2549 W WILCOX ST | Owned by City | RT-4 RT-4 RT-4 RT-4 RT-4 RS-3 RT-4 RT-4 RS-3 RT-4 RT-4 RS-3 RT-4 RS-3 RT-4 PMD 3 RT-4 RS-3 RT-4 PMD 3 RT-4 RS-3 RT-4 RS-3 RT-4 RT-4 RT-4 RT-4 RT-4 RT-4 RT-4 RT-4 | 27 NEAR WEST SIDE 27 HUMBOLDT PARK 27 HAST SIDE 27 NEAR WEST SIDE 27 NEAR WEST SIDE 27 NEAR WEST SIDE 27 NEAR WEST SIDE 27 HUMBOLDT PARK 27 EAST GARFIELD PARK 28 FAST GARFIELD PARK 29 EAST GARFIELD PARK 20 EAST GARFIELD PARK 21 EAST GARFIELD PARK 22 EAST GARFIELD PARK 23 EAST GARFIELD PARK 24 EAST GARFIELD PARK 25 EAST GARFIELD PARK 26 NEAR WEST SIDE 27 NEAR WEST SIDE 28 NEAR WEST SIDE 27 NEAR WEST SIDE 27 NEAR WEST SIDE 28 NEAR WEST SIDE 27 NEAR WEST SIDE 28 NEAR WEST SIDE 29 NEAR WEST SIDE 27 NEAR WEST SIDE 27 NEAR WEST SIDE 28 NEAR WEST SIDE 28 NEAR WEST SIDE 28 NEAR WEST SIDE 29 NEAR WEST SIDE 27 NEAR WEST SIDE 28 NEAR WEST SIDE 29 NEAR WEST SIDE 27 NEAR WEST SIDE 27 NEAR WEST SIDE 28 NEAR WEST SIDE 29 NEAR WEST SIDE 27 NEAR W | Partially Verified Verified Unverified | 9/1/1977 |
| 17-07-327-014-0000 16-11-124-043-0000 16-11-124-043-0000 16-11-131-022-0000 16-11-131-022-0000 16-11-131-043-0000 16-11-134-043-0000 16-11-104-029-0000 16-11-104-029-0000 16-11-201-024-0000 16-11-201-024-0000 16-11-201-024-0000 16-11-201-024-0000 16-11-103-019-0000 16-11-103-019-0000 16-11-103-019-0000 16-11-103-019-0000 16-11-103-019-0000 17-18-103-0000 17-18-103-0000 17-18-103-0000 17-18-103-0000 16-13-103-0000 16-13-103-0000 16-13-103-00000 16-13-103-00000 16-13-103-00000 16-13-103-00000 16-13-103-000000 16-13-103-009-0000 16-13-103-009-0000 16-13-103-009-0000 16-13-103-009-0000 16-13-103-009-0000 16-13-103-009-0000 16-13-103-009-0000 16-13-103-009-0000 16-13-103-009-0000 16-13-103-009-0000 16-13-103-009-0000 16-13-103-009-0000 16-13-103-009-0000 16-13-103-009-0000 16-13-103-009-0000 16-13-103-009-0000 16-13-103-009-0000 16-13-103-009-0000 16-13-103-009-0000 16-13-103-009-0000 16-13-103-009-0000 16-13-103-009-0000 16-13-103-009-0000 16-13-103-009-0000 16-13-103-009-0000 16-13-103-009-0000 16-13-103-009-0000 16-13-103-009-0000 | 2011 W WASHINGTON BLVD 506 N MONTICELLO AVE 637 N TRUMBULL AVE 411 N RIDGEWAY AVE 416 N LAWNDALE AVE 428 N TROY ST 549 N LAWNDALE AVE 3738 W HURON ST 726 N HAMILIN AVE 738 N ST LOUIS AVE 3501 W CHICAGO AVE 615 N KEDZIE AVE 619 N TROY ST 628 N RIDGEWAY AVE 225 N ALBANY AVE 2243 W FULTON ST 1220 N NORTH BRANCH ST 2059 W MADISON ST 2054 W WARREN BLVD 2126 W MADISON ST 2945 W JACKSON BLVD 2929 W MADISON ST 2927 W MADISON ST 2927 W MADISON ST 2927 W MADISON ST 2928 W MADISON ST 2928 W MADISON ST 2928 W MADISON ST 2929 W MADISON ST 2929 W MADISON ST 2929 W MADISON ST 2925 W MADISON ST 2553 W MADISON ST 2855 W LAKE ST 2432 W MADISON ST | Owned by City | RT-4 RT-4 RT-4 RT-4 RT-4 RT-4 RT-4 RT-4 | 27 NEAR WEST SIDE 27 HUMBOLDT PARK 27 EAST GARTIELD PARK 27 HUMBOLDT PARK 27 HUMBOLDT PARK 27 HUMBOLDT PARK 27 TEAST GARRIELD PARK 27 EAST GARRIELD PARK 27 NEAR WEST SIDE 27 EAST GARRIELD PARK 27 NEAR WEST SIDE 27 NEAR WEST SIDE 27 EAST GARRIELD PARK 27 NEAR WEST | Partially Verified Verified Unverified Verified Unverified | 9/1/1977 |
| 17-07-327-014-0000 16-11-124-043-0000 16-11-124-043-0000 16-11-131-022-0000 16-11-131-022-0000 16-11-131-043-0000 16-11-134-043-0000 16-11-104-029-0000 16-11-104-029-0000 16-11-104-029-0000 16-11-201-024-0000 16-11-201-024-0000 16-11-201-024-0000 16-11-104-019-0000 16-11-104-019-0000 16-11-104-019-0000 16-11-104-019-0000 16-11-104-019-0000 16-11-104-019-0000 16-11-104-019-0000 16-11-104-019-0000 17-18-103-009-0000 17-18-103-009-0000 16-13-103-009-0000 16-13-103-009-0000 16-13-103-009-0000 16-13-103-009-0000 16-13-103-009-0000 16-13-103-009-0000 16-13-103-009-0000 16-13-103-009-0000 16-13-103-009-0000 16-13-103-009-0000 16-13-103-009-0000 16-13-103-009-0000 16-13-103-009-0000 16-13-103-009-0000 16-13-103-009-0000 16-13-103-009-0000 16-13-103-009-0000 16-13-103-009-0000 16-13-103-009-0000 16-13-103-009-0000 16-13-103-009-0000 16-13-108-013-0000 16-13-108-013-0000 | 2011 W WASHINGTON BLVD 506 N MONTICELLO AVE 637 N TRUMBULL AVE 411 N RIDGEWAY AVE 416 N LAWNDALE AVE 428 N TROY ST 549 N LAWNDALE AVE 738 N HAWNDALE AVE 738 N HAWNDALE AVE 738 N ST LOUIS AVE 615 N KEDZIE AVE 615 N KEDZIE AVE 619 N TROY ST 628 N RIDGEWAY AVE 525 N ALBANY AVE 525 N ALBANY AVE 526 N ALBANY AVE 527 N WADISON ST 1020 N WADISON ST 1020 W MADISON ST 1021 W MADISON ST 1024 W WAREN BLVD 1021 W MADISON ST 1024 W WAREN BLVD 1029 W MADISON ST 1025 W MADISON ST 1026 W LAKE ST 1026 W LAKE ST | Owned by City - | RT-4 RT-4 RT-4 RT-4 RT-4 RT-4 RS-3 RT-4 RT-4 RS-3 RT-4 C1-1 RS-3 RT-4 RS-3 RT-4 RS-3 RT-4 RS-3 RT-4 RT-2 C1-2 C1-2 C1-2 C1-2 C1-2 C1-2 C1-2 C1 | 27 NEAR WEST SIDE 27 HUMBOLDT PARK 27 HOMBOLDT PARK 27 EAST GARTIELD PARK 27 HUMBOLDT PARK 27 EAST GARRIELD PAR | Partially Verified Verified Unverified | 9/1/1977 |
| 17-07-327-014-0000 16-11-124-043-0000 16-11-124-043-0000 16-11-131-022-0000 16-11-131-022-0000 16-11-131-023-0000 16-11-104-029-0000 16-11-104-029-0000 16-11-104-029-0000 16-11-201-009-0000 16-11-201-009-0000 16-11-104-010000 16-11-102-012-00000 16-11-110-000000 16-11-114-032-00000 16-11-114-032-00000 16-11-114-032-00000 16-11-114-032-00000 17-18-103-003-000000 17-18-103-003-0000000000000000000000000000 | 2011 W WASHINGTON BLVD 506 N MONTICELLO AVE 637 N TRUMBULL AVE 411 N RIDGEWAY AVE 416 N LAWNIDALE AVE 428 N TROY ST 549 N LAWNIDALE AVE 3738 W HURON ST 726 N HAMILIN AVE 3351 W CHICAGO AVE 619 N ST LOUIS AVE 619 N TOUIS AVE 619 N TROY ST 628 N RIDGEWAY AVE 629 N REDEZIE AVE 619 N TROY ST 1220 N NORTH BRANCH ST 1220 N NORTH BRANCH ST 1220 N NORTH BRANCH ST 1220 N WADISON ST 1245 W WARREN BLVD 1216 W MADISON ST 1245 W JACKSON BLVD 1292 W MADISON ST 1294 W JACKSON BLVD 1292 W MADISON ST 1295 W MADISON ST 12553 W MADISON ST 12555 W MADISON ST 12555 W MADISON ST 1285 W LAKE ST 1243 W MADISON ST 1285 W LAKE ST 1243 W MADISON ST 1330 S FRANCISCO AVE 12649 W WILCOX ST 1330 S FRANCISCO AVE 1269 W WILCOX ST 1216 W LAKE ST 12937 W FIFTH AVE | Owned by City | RT-4 RT-4 RT-4 RT-4 RT-4 RT-4 RT-4 RT-4 | 27 NEAR WEST SIDE 27 HUMBOLDT PARK 27 HOMBOLDT PARK 27 NEAR WEST SIDE 27 NEAR WEST SIDE 27 NEAR WEST SIDE 27 HUMBOLDT PARK 27 EAST GARFIELD PARK 27 NEAR WEST SIDE 27 EAST GARFIELD PARK 27 NEAR WEST SIDE 27 NEAR WEST SIDE 27 NEAR WEST SIDE 27 EAST GARFIELD PARK 27 | Partially Verified Verified Unverified | 9/1/1977 |
| 17-07-327-014-0000 16-11-124-043-0000 16-11-124-007-0000 16-11-131-022-0000 16-11-131-023-0000 16-11-131-023-0000 16-11-104-029-0000 16-11-104-029-0000 16-11-104-029-0000 16-11-104-029-0000 16-11-101-024-0000 16-11-101-009-0000 16-11-101-009-0000 16-11-101-009-0000 16-11-101-009-0000 16-11-101-009-0000 16-11-101-009-0000 16-11-101-009-0000 16-11-101-009-0000 17-18-101-009-0000 17-18-101-009-0000 17-18-101-009-0000 17-18-101-009-0000 18-13-111-003-00000 16-13-111-003-00000 16-13-111-003-00000 16-13-103-009-00000 16-13-103-009-00000 16-13-103-009-00000 16-13-103-009-00000 16-13-103-009-00000 16-13-103-009-00000 16-13-103-009-00000 16-13-103-009-00000 16-13-103-009-00000 16-13-103-009-00000 16-13-103-009-00000 16-13-103-009-00000 16-13-202-009-00000 16-13-202-009-00000 16-13-202-009-00000 16-13-312-016-00000 16-13-312-016-00000 16-13-312-016-00000 16-13-3103-000000 16-13-3103-000000 16-13-3103-0000000 16-13-3103-00000000000000000000000000000 | 2011 W WASHINGTON BLVD 506 M MONTICELLO AVE 637 N TRUMBULL AVE 411 N RIDGEWAY AVE 416 N LAWNDALE AVE 428 N TROY ST 549 N LAWNDALE AVE 3738 W HURON ST 726 N HAMLIN AVE 738 N ST LOUIS AVE 610 N CENTRAL PARK AVE 615 N KEDZIE AVE 619 N TROY ST 628 N RIDGEWAY AVE 525 N ALBANY AVE 525 N ALBANY AVE 525 N ALBANY AVE 526 W MADISON ST 1220 N NORTH BRANCH ST 12054 W WARREN BLVD 1216 W MADISON ST 954 N HAMLIN AVE 939 N DRAKE AVE 2842 W ADAMS ST 2927 W MADISON ST 2927 W MADISON ST 2927 W MADISON ST 2925 W MADISON ST 2925 W MADISON ST 2925 W MADISON ST 2543 W WARREN BLVD 127 S SACRAMENTO BLVD 1494 W MONROE ST 2553 W MADISON ST 2533 S FRANCISCO AVE 2649 W WILCOX ST 3126 W LAKE ST 2937 W FIFTH AVE 3112 W WALNUT ST | Owned by City - | RT-4 RT-4 RT-4 RS-3 RT-4 RS-3 RT-4 RT-4 RS-3 RT-4 C1-1 RS-3 RT-4 PMD 3 B1-3 RT-4 PMD 3 RT-4 PMD 3 RT-4 PMD 3 RT-4 PMD 3 RT-4 RT-4 PMD 3 RT-4 RT-4 PMD 3 RT-4 RT-4 RT-4 RT-4 RT-4 RT-4 RT-4 RT-4 | 27 NEAR WEST SIDE 27 HUMBOLDT PARK 27 NEAR WEST SIDE 27 NEAR WEST SIDE 27 NEAR WEST SIDE 27 NEAR WEST SIDE 27 HUMBOLDT PARK 27 EAST GARFIELD PARK 27 NEAR WEST SIDE 28 TEAST GARFIELD PARK 29 NEAR WEST SIDE 27 NEAR WEST SIDE 28 TEAST GARFIELD PARK 27 NEAR GARFIELD PARK 28 TEAST GARFIELD PARK 29 TEAST GARFIELD PARK 27 EAST GARFIELD PARK 28 EAST GARFIELD PARK 29 EAST GARFIELD P | Partially Verified Verified Unverified | 9/1/1977 |
| 17-07-327-014-0000 16-11-124-043-0000 16-11-124-043-0000 16-11-131-022-0000 16-11-131-022-0000 16-11-131-023-0000 16-11-104-029-0000 16-11-104-029-0000 16-11-104-029-0000 16-11-104-029-0000 16-11-104-019-0000 16-11-101-001-0000 16-11-101-001-0000 16-11-101-001-0000 16-11-103-019-0000 16-11-103-019-0000 16-11-103-019-0000 16-11-114-032-0000 16-11-103-019-0000 17-18-103-023-0000 17-18-103-023-0000 17-18-103-019-0000 16-13-110-0000 16-13-110-0000 16-13-110-0000 16-13-111-023-0000 16-13-110-0000 16-13-110-0000 16-13-110-0000 16-13-103-009-0000 16-13-103-009-0000 16-13-103-009-0000 16-13-103-009-0000 16-13-103-009-0000 16-13-103-009-0000 16-13-103-009-0000 16-13-103-009-0000 16-13-103-009-0000 16-13-103-009-0000 16-13-103-009-0000 16-13-103-009-0000 16-13-103-009-0000 16-13-103-009-0000 16-13-103-009-0000 16-13-103-009-0000 16-13-103-009-0000 16-13-103-013-0000 16-13-103-013-0000 16-13-103-013-0000 16-13-103-013-0000 16-11-212-013-0000 | 2011 W WASHINGTON BLVD 506 N MONTICELLO AVE 637 N TRUMBULL AVE 411 N RIDGEWAY AVE 416 N LAWNDALE AVE 428 N TROY ST 549 N LAWNDALE AVE 738 N HURON ST 726 N HAMLIN AVE 738 N ST LOUIS AVE 615 N KEDZIE AVE 615 N KEDZIE AVE 619 N TROY ST 628 N RIDGEWAY AVE 525 N ALBANY AVE 2243 W FULTON ST 1220 N NORTH BRANCH ST 1209 W MADISON ST 12054 W WARREN BLVD 2126 W MADISON ST 954 N HAMLIN AVE 2842 W ADAMS ST 2952 W MADISON ST 2929 W MADISON ST 2929 W MADISON ST 2929 W MADISON ST 2929 W MADISON ST 2921 W MADISON ST 2925 W JACKSON BLVD 2929 W MADISON ST 2925 W MADISON ST 2933 W MAREN BLVD 127 S SACRAMENTO ST 2835 W LAKE ST 2837 W MADISON ST 330 S FRANCISCO AVE 2649 W WILCOX ST 3126 W LAKE ST 2937 W FIFTH AVE 3112 W WALNUT ST 626 N CHRISTIANA AVE | Owned by City | RT-4 RT-4 RT-4 RT-4 RT-4 RT-4 RS-3 RT-4 RT-4 RS-3 RT-4 RT-4 RS-3 RT-4 RS-3 RT-4 RS-3 RT-4 RS-3 RT-4 RT-2 C1-2 C1-2 C1-2 C1-2 C1-2 C1-2 C1-2 M1-2 C1-2 M1-3 RT-4 RT-4 RT-4 RT-4 RT-4 RT-4 RT-4 RT-4 | 27 NEAR WEST SIDE 27 HUMBOLDT PARK 27 HOMBOLDT PARK 27 NEAR WEST SIDE 27 NEAR WEST SIDE 27 NEAR WEST SIDE 27 HUMBOLDT PARK 27 EAST GARFIELD PARK 27 EAST GARFIE | Partially Verified Verified Unverified | 9/1/1977 |
| 17-07-327-014-0000 16-11-124-043-0000 16-11-124-043-0000 16-11-131-022-0000 16-11-131-022-0000 16-11-131-043-0000 16-11-134-043-0000 16-11-104-029-0000 16-11-104-029-0000 16-11-201-024-0000 16-11-201-024-0000 16-11-201-024-0000 16-11-201-024-0000 16-11-104-012-0000 16-11-104-012-0000 16-11-104-012-0000 16-11-104-012-0000 16-11-104-012-0000 16-11-104-012-0000 16-11-104-012-0000 16-11-104-012-0000 16-11-104-012-0000 16-11-104-012-0000 16-11-104-012-0000 16-11-104-012-0000 16-11-104-012-0000 16-11-104-012-0000 16-11-104-012-0000 16-11-104-012-0000 16-11-104-012-0000 16-11-104-012-0000 16-11-104-012-0000 16-11-104-012-0000 16-11-104-012-0000 16-11-104-012-0000 16-11-104-012-0000 16-11-104-012-0000 16-11-104-012-0000 16-11-104-010-0000 16-11-104-010-0000 16-11-104-010-0000 16-11-104-010-0000 16-11-104-010-0000 16-11-104-010-0000 16-11-104-010-0000 16-11-104-010-0000 16-11-104-010-0000 16-11-104-010-0000 16-11-104-010-0000 16-11-104-010-0000 16-11-104-010-0000 16-11-104-010-0000 16-11-104-010-0000 16-11-104-010-0000 16-11-104-010-0000 16-11-104-010-0000 16-11-104-010-0000 16-11-104-010-0000 16-11-104-010-0000 16-11-104-010-0000 16-11-104-010-0000 16-11-104-010-0000 16-11-104-010-0000 | 2011 W WASHINGTON BLVD 506 N MONTICELLO AVE 637 N TRUMBULL AVE 411 N RIDGEWAY AVE 416 N LAWNDALE AVE 428 N TROY ST 549 N LAWNDALE AVE 738 W HURON ST 726 N HAMLIN AVE 738 N ST LOUIS AVE 615 N KEDZIE AVE 615 N KEDZIE AVE 619 N TROY ST 628 N RIDGEWAY AVE 525 N ALBANY AVE 525 N ALBANY AVE 526 N ALBANY AVE 527 N W FULTON ST 1220 N NORTH BRANCH ST 1020 N W MADISON ST 1024 W WARREN BLVD 2126 W MADISON ST 924 W MADISON ST 925 W JACKSON BLVD 229 W MADISON ST 2925 W MADISON ST 2933 W MADISON ST 2933 W MADISON ST 2533 W MADISON ST 2535 W LAKE ST 2337 W FIFTH AVE 3112 W WALNUT ST 626 N CHRISTIANA AVE 3409 W FRANKLIN BLVD 2056 W WARDISON ST | Owned by City | RT-4 RT-4 RT-4 RT-4 RT-4 RT-4 RS-3 RT-4 RT-4 RS-3 RT-4 RT-4 RS-3 RT-4 RS-3 RT-4 RS-3 RT-4 RS-3 RT-4 RT-2 C1-2 C1-2 C1-2 C1-2 C1-2 C1-2 M1-2 C1-2 M1-3 RT-4 RT-4 RT-4 RT-4 RT-4 RT-4 RT-4 RT-4 | 27 NEAR WEST SIDE 27 HUMBOLDT PARK 27 HOMBOLDT PARK 27 EAST GARFIELD PARK 27 HUMBOLDT PARK 27 EAST GARRIELD PARK 27 EAST GARRIELD PARK 27 EAST GARRIELD PARK 28 EAST GARRIELD PARK 27 HUMBOLDT PARK 27 | Partially Verified Verified Unverified | 9/1/1977 |
| 17-07-327-014-0000 16-11-124-043-0000 16-11-124-043-0000 16-11-131-022-0000 16-11-131-022-0000 16-11-131-043-0000 16-11-104-029-0000 16-11-104-029-0000 16-11-104-029-0000 16-11-201-024-0000 16-11-201-024-0000 16-11-201-024-0000 16-11-201-024-0000 16-11-104-012-0000 16-11-104-012-0000 16-11-104-012-0000 16-11-104-012-0000 16-11-104-012-0000 16-11-104-012-0000 16-11-104-012-0000 16-11-104-012-0000 16-11-104-012-0000 16-11-104-012-0000 16-11-104-012-0000 16-11-104-012-0000 16-11-104-012-0000 16-11-104-012-0000 16-11-104-012-0000 16-11-104-012-0000 16-11-104-012-0000 16-11-104-012-0000 16-11-104-012-0000 16-11-104-012-0000 16-11-104-012-0000 16-11-104-012-0000 16-11-104-012-0000 16-11-104-012-0000 16-11-104-012-0000 16-11-104-010-0000 16-11-104-010-0000 16-11-104-010-0000 16-11-104-010-0000 16-11-104-010-0000 16-11-104-010-0000 16-11-104-010-0000 16-11-104-010-0000 16-11-104-010-0000 16-11-104-010-0000 16-11-104-010-0000 16-11-104-010-0000 16-11-104-010-0000 16-11-104-010-0000 16-11-104-010-0000 16-11-104-010-0000 16-11-104-010-0000 16-11-104-010-0000 16-11-104-010-0000 16-11-104-010-0000 16-11-104-010-0000 16-11-104-010-0000 16-11-104-010-0000 | 2011 W WASHINGTON BLVD 506 N MONTICELLO AVE 637 N TRUMBULL AVE 411 N RIDGEWAY AVE 416 N LAWNIDALE AVE 428 N TROY ST 549 N LAWNIDALE AVE 3738 W HURON ST 726 N HAMILIN AVE 3738 W HURON ST 726 N HAMILIN AVE 3738 W HURON ST 726 N HAMILIN AVE 738 N ST LOUIS AVE 619 N TOUIS AVE 619 N TROY ST 628 N RIDGEWAY AVE 629 N KEDZIE AVE 619 N TROY ST 1220 N NORTH BRANCH ST 1220 N NORTH BRANCH ST 1220 N WADISON ST 1220 N WADISON ST 1245 W WARREN BLVD 1216 W MADISON ST 1295 W JACKSON BLVD 1292 W MADISON ST 1295 W JACKSON BLVD 1292 W MADISON ST 12925 W MADISON ST 12925 W MADISON ST 12925 W MADISON ST 12925 W MADISON ST 12927 W MADISON ST 12928 W MADISON ST 12938 W WARREN BLVD 127 S SACRAMENTO BLVD 1449 W MONROE ST 12553 W MADISON ST 12553 W MADISON ST 12553 W MADISON ST 12555 W MADISON ST 12555 W MADISON ST 12555 W MADISON ST 12553 W MADISON ST 12533 W MADISON ST 12533 W MADISON ST 12553 W MADISON ST 12553 W MADISON ST 12553 W MADISON ST 12633 W FRANKLIN SLVD 1264 N CHRISTIANA AVE 1266 N CHRISTIANA AVE 1312 W WALNUT ST 1266 N CHRISTIANA AVE 13409 W FRANKLIN BLVD 12656 W WARREN BLVD | Owned by City - | RT-4 RT-4 RT-4 RT-4 RT-4 RT-4 RT-4 RT-3 RT-4 RT-4 RT-3 RT-4 RT-4 RS-3 RT-4 RS-3 RT-4 RS-3 RT-4 RS-3 RT-4 RT-2 C1-2 C1-2 RT-4 PD 103 C1-2 RT-4 PD 103 C1-2 RT-4 RT-4 RT-4 RT-4 RT-4 RT-4 RT-4 RT-4 | 27 NEAR WEST SIDE 27 HUMBOLDT PARK 27 EAST GARFIELD PARK 27 EAST GARFIELD PARK 27 EAST GARFIELD PARK 28 FAST GARFIELD PARK 27 EAST GARFIELD PARK 27 EAST GARFIELD PARK 28 FAST GARFIELD PARK 29 EAST GARFIELD PARK 20 FAST GARFIELD PARK 21 EAST GARFIELD PARK 27 EAST GARFIELD PARK 27 EAST GARFIELD PARK 28 FAST GARFIELD PARK 29 FAST GARFIELD PARK 21 EAST GARFIELD PARK 27 HUMBOLDT PAR | Partially Verified Verified Unverified | 9/1/1977 |
| 17-07-327-014-0000 16-11-124-043-0000 16-11-121-007-0000 16-11-131-022-0000 16-11-131-022-0000 16-11-131-023-0000 16-11-104-029-0000 16-11-104-029-0000 16-11-104-029-0000 16-11-104-029-0000 16-11-104-009-0000 16-11-104-009-0000 16-11-104-009-0000 16-11-102-012-00000 16-11-108-019-00000 16-11-108-019-00000 16-11-108-019-00000 16-11-108-019-00000 17-18-103-023-00000 17-18-103-023-00000 17-18-103-023-00000 17-18-103-003-00000 16-13-110-000000 16-13-110-000000000000000000000000000000 | 2011 W WASHINGTON BLVD 506 M MONTICELLO AVE 637 N TRUMBULL AVE 411 N RIDGEWAY AVE 416 N LAWNDALE AVE 428 N TROY ST 549 N LAWNDALE AVE 3738 W HURON ST 726 N HAMLIN AVE 3738 W HURON ST 726 N HAMLIN AVE 738 N ST LOUIS AVE 615 N KEDZIE AVE 615 N KEDZIE AVE 619 N TROY ST 628 N RIDGEWAY AVE 525 N ALBANY AVE 525 N ALBANY AVE 525 N ALBANY AVE 526 N WADISON ST 1220 N NORTH BRANCH ST 1220 N WARREN BLVD 1216 W MADISON ST 939 N DRAKE AVE 2842 W ADAMS ST 2945 W JACKSON BLVD 2929 W MADISON ST 2927 W MADISON ST 2927 W MADISON ST 2927 W MADISON ST 2928 W MADISON ST 2928 W MADISON ST 2928 W MADISON ST 2929 W MADISON ST 2929 W MADISON ST 2929 W MADISON ST 2921 W MADISON ST 2925 W MADISON ST 2933 W MADISON ST 2543 W WARREN BLVD 127 S SACRAMENTO BLVD 149 W MONROE ST 2553 W MADISON ST 2533 W MADISON ST 2533 W MADISON ST 2533 W MADISON ST 2533 W MADISON ST 2539 W MAREN BLVD 127 S ACRAMENTO BLVD 149 W MONROE ST 2555 W MADISON ST 2531 W MADISON ST 2532 W MADISON ST 2533 W MADISON ST 2534 W WARREN BLVD 127 S ACRAMENTO BLVD 149 W WORKEN BLVD 150 W WARREN BLVD 150 W | Owned by City - | RT-4 RT-4 RT-4 RT-4 RS-3 RT-4 RT-2 RT-4 RT-3 RT-4 RT-3 RT-4 RT-3 RT-4 RT-4 RT-4 RT-4 RT-4 RT-4 RT-4 RT-4 | 27 NEAR WEST SIDE 27 HUMBOLDT PARK 27 NEAR WEST SIDE 27 NEAR WEST SIDE 27 NEAR WEST SIDE 27 NEAR WEST SIDE 28 TAST GARFIELD PARK 27 EAST GARFIELD PARK 27 EAST GARFIELD PARK 28 TEAST GARFIELD PARK 29 EAST GARFIELD PARK 20 TEAST GARFIELD PARK 21 EAST GARFIELD PARK 27 NEAR WEST SIDE 27 NEAR WEST SIDE 27 NEAR WEST SIDE 27 EAST GARFIELD PARK 27 HUMBOLDT PARK 27 HUMBOL | Partially Verified Verified Unverified | 9/1/1977 |
| 17-07-327-014-0000 16-11-124-043-0000 16-11-124-043-0000 16-11-131-022-0000 16-11-131-022-0000 16-11-131-023-0000 16-11-104-029-0000 16-11-104-029-0000 16-11-104-029-0000 16-11-201-009-0000 16-11-201-009-0000 16-11-103-019-0000 16-11-103-019-0000 16-11-103-019-0000 16-11-103-019-0000 16-11-103-019-0000 16-11-103-019-0000 16-11-103-019-0000 16-11-103-019-0000 16-11-103-019-0000 16-11-103-019-0000 16-11-103-019-0000 16-11-103-019-0000 16-11-103-019-0000 16-11-103-019-0000 16-11-103-019-0000 16-11-103-019-0000 16-11-103-019-0000 16-11-103-019-0000 16-11-103-019-0000 16-113-103-019-0000 16-113-103-019-0000 16-113-103-019-0000 16-113-103-019-0000 16-113-103-019-0000 16-113-103-019-0000 16-113-103-019-0000 16-113-103-019-0000 16-113-103-019-0000 16-113-103-019-0000 16-113-103-019-0000 16-113-103-019-0000 16-113-103-019-0000 16-113-103-019-0000 16-113-103-019-0000 16-113-103-019-0000 16-113-103-019-0000 16-113-103-019-0000 16-113-103-019-0000 16-113-103-019-0000 16-113-103-019-0000 16-113-103-019-0000 16-113-103-019-0000 16-113-103-019-0000 16-113-103-019-0000 16-113-103-019-0000 16-113-103-019-0000 16-113-103-019-0000 16-113-103-019-0000 16-113-103-019-0000 16-113-103-019-0000 16-113-103-019-0000 16-113-103-019-0000 16-113-103-019-0000 16-113-103-019-0000 16-113-103-019-0000 16-113-103-019-0000 16-113-103-019-0000 16-113-103-019-0000 16-113-103-019-0000 16-113-103-019-0000 16-113-103-019-0000 16-113-103-019-0000 16-113-103-019-0000 16-113-103-019-0000 | 2011 W WASHINGTON BLVD 506 N MONTICELLO AVE 637 N TRUMBULL AVE 411 N RIDGEWAY AVE 416 N LAWNDALE AVE 428 N TROY ST 549 N LAWNDALE AVE 3738 W HURON ST 726 N HAMILIN AVE 3381 NST LOUIS AVE 615 N KEDZIE AVE 615 N KEDZIE AVE 619 N TROY ST 628 N RIDGEWAY AVE 525 N ALBANY AVE 525 N ALBANY AVE 526 N WADISON ST 1020 N WADISON ST 1021 W WARREN BLVD 1216 W MADISON ST 1024 W WARREN BLVD 1216 W MADISON ST 1025 W JACKSON BLVD 1029 W MADISON ST 1029 W MADISON ST 1025 W MADISON ST 1025 W JACKSON BLVD 1029 W MADISON ST 1029 W MADISON ST 1029 W MADISON ST 1029 W MADISON ST 1025 W JACKSON BLVD 1029 W MADISON ST 1025 W MADISON ST 1033 W MAREN BLVD 1149 W MONROE ST 1055 W MADISON ST 1056 W LAKE ST 1057 W HARMILIN AVE 1056 W WARREN BLVD 1057 W HAMILIN AVE 1057 W HAMILIN AVE | Owned by City | RT-4 RT-4 RT-4 RT-4 RT-4 RT-4 RS-3 RT-4 RT-4 RS-3 RT-4 RT-4 RS-3 RT-4 RS-3 RT-4 RS-3 RT-4 RS-3 RT-4 RT-4 RS-3 RT-4 RT-2 C1-2 C1-2 C1-2 C1-2 C1-2 M1-2 C1-2 M1-2 C1-2 M1-2 RT-4 RT-4 RT-4 RT-4 RT-4 RT-4 RT-1 RT-4 RT-1 RT-1 RS-3 RT-4 RT-4 RT-4 RT-1 RT-1 RT-1 RT-1 RT-1 RT-1 RT-1 RT-1 | 27 NEAR WEST SIDE 27 HUMBOLDT PARK 27 HOMBOLDT PARK 27 PARA WEST SIDE 27 NEAR WEST SIDE 27 NEAR WEST SIDE 27 NEAR WEST SIDE 27 HUMBOLDT PARK 27 EAST GARFIELD PARK 27 NEAR WEST SIDE 27 EAST GARFIELD PARK 27 NEAR WEST SIDE 27 EAST GARFIELD PARK 27 HUMBOLDT PARK 27 | Partially Verified Verified Unverified | 9/1/1977 |
| 17-07-327-014-0000 16-11-124-043-0000 16-11-124-007-0000 16-11-131-042-0000 16-11-131-043-0000 16-11-131-043-0000 16-11-104-029-0000 16-11-104-029-0000 16-11-104-029-0000 16-11-104-029-0000 16-11-104-009-0000 16-11-104-009-0000 16-11-104-009-0000 16-11-104-009-0000 16-11-104-009-0000 16-11-104-009-0000 16-11-104-009-0000 16-11-104-009-0000 17-18-103-009-0000 17-18-103-009-0000 17-18-103-009-0000 17-18-103-009-0000 18-13-111-003-00000 16-13-111-003-00000 16-13-111-003-00000 16-13-111-003-00000 16-13-111-003-00000 16-13-103-009-00000 16-13-103-009-00000 16-13-103-009-00000 16-13-103-009-00000 16-13-103-009-00000 16-13-103-009-00000 16-13-103-009-00000 16-13-103-009-00000 16-13-103-009-00000 16-13-103-009-00000 16-13-103-009-00000 16-13-103-009-00000 16-13-103-009-00000 16-13-103-009-00000 16-13-103-009-00000 16-11-11-103-103-000000 16-11-11-103-103-0000000 16-11-11-103-103-00000000000000000000000 | 2011 W WASHINGTON BLVD 506 M MONTICELLO AVE 637 N TRUMBULL AVE 411 N RIDGEWAY AVE 416 N LAWNDALE AVE 428 N TROY ST 549 N LAWNDALE AVE 738 N HAWNDALE AVE 738 N HAWNDALE AVE 738 N ST LOUIS AVE 600 N CENTRAL PARK AVE 615 N KEDZIE AVE 619 N TROY ST 628 N RIDGEWAY AVE 525 N ALBANY AVE 525 N ALBANY AVE 526 N ALBANY AVE 526 N WADISON ST 1220 N NORTH BRANCH ST 2059 W MADISON ST 2054 W WARREN BLVD 2126 W MADISON ST 2937 W HADISON ST 2937 W MADISON ST 2927 W MADISON ST 2927 W MADISON ST 2927 W MADISON ST 2938 W WARREN BLVD 127 S SACRAMENTO BLVD 1479 W MADISON ST 2932 W WARREN BLVD 127 S SACRAMENTO BLVD 1479 W MADISON ST 2533 W MADISON ST 2544 W WILLOX ST 3126 W LAKE ST 2432 W WARRIN BLVD 2056 W MADISON ST 2011 N EEDZIE AVE 2137 W LAKE ST 237 N HAMLIN AVE 264 N RIDGEWAY AVE | Owned by City - | RT-4 RT-4 RT-4 RT-4 RT-4 RS-3 RT-4 RT-4 RS-3 RT-4 RT-4 RS-3 RT-4 RT-4 RS-3 RT-4 RT-4 RT-4 RT-1 RT-4 RT-1 RT-1 RT-1 RT-1 RT-1 RT-1 RT-1 RT-1 | 27 NEAR WEST SIDE 27 HUMBOLDT PARK 27 HAST SIDE 27 NEAR WEST SIDE 27 NEAR WEST SIDE 27 NEAR WEST SIDE 27 NEAR WEST SIDE 27 HUMBOLDT PARK 27 EAST GARFIELD PARK 27 EAST GARFIELD PARK 27 EAST GARFIELD PARK 28 FAST GARFIELD PARK 29 EAST GARFIELD PARK 20 EAST GARFIELD PARK 21 EAST GARFIELD PARK 27 EAST GARFIELD PARK 27 EAST GARFIELD PARK 28 FAST GARFIELD PARK 29 EAST GARFIELD PARK 21 EAST GARFIELD PARK 27 NEAR WEST SIDE 27 NEAR WEST SIDE 28 NEAR WEST SIDE 29 NEAR WEST SIDE 27 NEAR WEST SIDE 27 EAST GARFIELD PARK 27 HUMBOLDT PARK 27 H | Partially Verified Verified Unverified | 9/1/1977 |
| 17-07-327-014-0000 16-11-124-043-0000 16-11-121-007-0000 16-11-131-022-0000 16-11-131-022-0000 16-11-131-03-0000 16-11-104-029-0000 16-11-104-029-0000 16-11-104-029-0000 16-11-101-028-0000 16-11-101-009-0000 16-11-101-009-0000 16-11-117-041-0000 16-12-102-012-0000 16-12-102-012-0000 16-12-108-012-0000 16-12-108-012-0000 16-12-108-012-0000 16-12-108-012-0000 16-12-108-012-0000 16-12-108-012-0000 16-13-108-012-0000 17-18-103-023-0000 17-18-103-023-0000 17-18-103-013-0000 16-13-111-023-0000 16-13-111-023-0000 16-13-111-03-010-0000 16-13-110-0000 16-13-110-0000 16-13-108-010-0000 16-13-108-010-0000 16-13-108-010-0000 16-13-108-010-0000 16-13-108-010-0000 16-13-108-010-0000 16-13-108-010-0000 16-13-108-010-0000 16-13-108-010-0000 16-13-108-010-0000 16-13-108-010-0000 16-13-108-010-0000 16-11-112-010-0000 16-11-112-010-0000 16-11-112-010-0000 16-11-111-00000 16-11-111-00000 16-11-111-00000 16-11-111-00000 16-11-111-000000 16-11-111-000000 16-11-111-000000 16-11-111-000000 16-11-111-000000 16-11-111-000000 16-11-111-000000 16-11-111-0000000 16-11-111-0000000000 | 2011 W WASHINGTON BLVD 506 M MONTICELLO AVE 637 N TRUMBULL AVE 411 N RIDGEWAY AVE 416 N LAWNDALE AVE 428 N TROY ST 549 N LAWNDALE AVE 3738 W HURON ST 726 N HAMLIN AVE 738 N ST LOUIS AVE 615 N KEDZIE AVE 615 N KEDZIE AVE 619 N TROY ST 628 N RIDGEWAY AVE 525 N ALBANY AVE 525 N ALBANY AVE 526 N ALBANY AVE 527 N WADISON ST 1020 N WADISON ST 1021 W MADISON ST 1024 W WARREN BLVD 1126 W MADISON ST 1024 W WARREN BLVD 1127 S ACCRAMENTO BLVD 1127 S ACCRAMENTO BLVD 1128 W MADISON ST 10292 W MADISON ST 10292 W MADISON ST 10292 W MADISON ST 10292 W MADISON ST 10293 W DARKE AVE 1034 W WAREN BLVD 1127 S ACCRAMENTO BLVD 1149 W MONROE ST 1035 W WAREN BLVD 1127 S ACCRAMENTO BLVD 1149 W MONROE ST 1035 W ARREN BLVD 1127 S ACCRAMENTO BLVD 1149 W MONROE ST 1035 W ARREN BLVD 1127 S ACCRAMENTO BLVD 1149 W MONROE ST 1035 W MADISON ST 1031 W FRANKLIN BLVD 1036 W WARREN BLVD 1036 W WARREN BLVD 1037 W FRANKLIN BLVD 1056 W WARREN BLVD 1056 W RAREN BLVD 1056 W WARREN BLVD 1056 W RAREN BLVD 1056 W WARREN BLVD 1056 W WARREN BLVD 1056 W WARREN BLVD 1056 W RAREN | Owned by City - | RT-4 RT-4 RT-4 RT-4 RT-4 RT-4 RS-3 RT-4 RT-4 RS-3 B3-1 RT-4 RS-3 RT-4 RS-3 RT-4 RS-3 RT-4 RT-3 RT-4 RT-3 RT-4 RT-3 RT-4 RT-3 RT-4 RT-4 RT-4 RT-4 RT-4 RT-4 RT-4 RT-4 | 27 NEAR WEST SIDE 27 HUMBOLDT PARK 27 NEAR WEST SIDE 27 NEAR WEST SIDE 27 NEAR WEST SIDE 27 HUMBOLDT PARK 27 EAST GARFIELD PARK 27 NEAR WEST SIDE 27 EAST GARFIELD PARK 27 NEAR WEST SIDE 27 EAST GARFIELD PARK 27 HUMBOLDT PARK 27 HUMBO | Partially Verified Verified Unverified Unverified Unverified Unverified Unverified Verified Unverified | 9/1/1977 |
| 17-07-327-014-0000 16-11-124-043-0000 16-11-124-007-0000 16-11-131-042-0000 16-11-131-043-0000 16-11-131-043-0000 16-11-104-029-0000 16-11-104-029-0000 16-11-104-029-0000 16-11-104-029-0000 16-11-104-009-0000 16-11-104-009-0000 16-11-104-009-0000 16-11-104-009-0000 16-11-104-009-0000 16-11-104-009-0000 16-11-104-009-0000 16-11-104-009-0000 17-18-103-009-0000 17-18-103-009-0000 17-18-103-009-0000 17-18-103-009-0000 18-13-111-003-00000 16-13-111-003-00000 16-13-111-003-00000 16-13-111-003-00000 16-13-111-003-00000 16-13-103-009-00000 16-13-103-009-00000 16-13-103-009-00000 16-13-103-009-00000 16-13-103-009-00000 16-13-103-009-00000 16-13-103-009-00000 16-13-103-009-00000 16-13-103-009-00000 16-13-103-009-00000 16-13-103-009-00000 16-13-103-009-00000 16-13-103-009-00000 16-13-103-009-00000 16-13-103-009-00000 16-11-11-103-103-000000 16-11-11-103-103-0000000 16-11-11-103-103-00000000000000000000000 | 2011 W WASHINGTON BLVD 506 M MONTICELLO AVE 637 N TRUMBULL AVE 411 N RIDGEWAY AVE 416 N LAWNDALE AVE 428 N TROY ST 549 N LAWNDALE AVE 738 N HAWNDALE AVE 738 N HAWNDALE AVE 738 N ST LOUIS AVE 600 N CENTRAL PARK AVE 615 N KEDZIE AVE 619 N TROY ST 628 N RIDGEWAY AVE 525 N ALBANY AVE 525 N ALBANY AVE 526 N ALBANY AVE 526 N WADISON ST 1220 N NORTH BRANCH ST 2059 W MADISON ST 2054 W WARREN BLVD 2126 W MADISON ST 2937 W HADISON ST 2937 W MADISON ST 2927 W MADISON ST 2927 W MADISON ST 2927 W MADISON ST 2938 W WARREN BLVD 127 S SACRAMENTO BLVD 1479 W MADISON ST 2932 W WARREN BLVD 127 S SACRAMENTO BLVD 1479 W MADISON ST 2533 W MADISON ST 2544 W WILLOX ST 3126 W LAKE ST 2432 W WARRIN BLVD 2056 W MADISON ST 2011 N EEDZIE AVE 2137 W LAKE ST 237 N HAMLIN AVE 264 N RIDGEWAY AVE | Owned by City - | RT-4 RT-4 RT-4 RT-4 RT-4 RS-3 RT-4 RT-4 RS-3 RT-4 RT-4 RS-3 RT-4 RT-4 RS-3 RT-4 RT-4 RT-4 RT-1 RT-4 RT-1 RT-1 RT-1 RT-1 RT-1 RT-1 RT-1 RT-1 | 27 NEAR WEST SIDE 27 HUMBOLDT PARK 27 HAST SIDE 27 NEAR WEST SIDE 27 NEAR WEST SIDE 27 NEAR WEST SIDE 27 NEAR WEST SIDE 27 HUMBOLDT PARK 27 EAST GARFIELD PARK 27 EAST GARFIELD PARK 27 EAST GARFIELD PARK 28 FAST GARFIELD PARK 29 EAST GARFIELD PARK 20 EAST GARFIELD PARK 21 EAST GARFIELD PARK 27 EAST GARFIELD PARK 27 EAST GARFIELD PARK 28 FAST GARFIELD PARK 29 EAST GARFIELD PARK 21 EAST GARFIELD PARK 27 NEAR WEST SIDE 27 NEAR WEST SIDE 28 NEAR WEST SIDE 29 NEAR WEST SIDE 27 NEAR WEST SIDE 27 EAST GARFIELD PARK 27 HUMBOLDT PARK 27 H | Partially Verified Verified Unverified | 9/1/1977 |

| 16-11-116-021-0000 16-11-113-021-0000 | | | | | | |
|--------------------------------------------------------------------------------------------------------------------------------------------------------------------------------------------------------------------------------------------------------------------------------------------------------------------------------------------------------------------------------------------------------------------------------------------------------------------------------------------------------------------------------------------------------------------------------------------------------------------------------------------------------------------------------------------------------------------------------------------------------------------------------------------------------------------------------------------------------------------------------------------------|-------------------------------------------------------------------------------------------------------------------------------------------------------------------------------------------------------------------------------------------------------------------------------------------------------------------------------------------------------------------------------------------------------------------------------------------------------------------------------------------------------------------------------------------------------------------------------------------------------------------------------------------------------------------------------------------------------------------------------------------------------------------------------------------------------------------------------------|-----------------------------------------------------------------------------------------------------------------------------------------------------------------------------------------------------------------------------------------------------------------------------------------------------------------------------------------------------------------------------------------------------------------------------------------------------------------------------------------------------------------------------------------------------------------------------------------------------------------------------------------------------------------------------------------------------------------------------------------------------------------------------------------------------------------------------------------------------------------------------------------------------------------------------------------------|------------------------------------------------------------------------------------------------------------------------------------------------------------------------------------------------------------------------------------------------------------------------------------------------------------------------------------------------------------------------------------------------------------------------------------------------------------------------------------------------------------------------------------------------------------------------------------------------------------------------------------------------------------------------------------------------------------------------------------------------------------------------------------------------------------------------------------|--------------------------------------------------------------------------------------------------------------------------------------------------------------------------------------------------------------------------------------------------------------------------------------------------------------------------------------------------------------------------------------------------------------------------------------------------------------------------------------------------------------------------------------------------------------------------------------------------------------------------------------------------------------------------------------------------------------------------------------------------------------------------------------------------------------------------------------------------------------------------------------------------------------------------------------------------------------------------------------------------------------------------------------------------------------------------------------------------------------------------------------------------------------------------------------------------------------------------------------------------------------------------------------------------------------------------------------------------------------------------------------------------------------------------------------------------------------------------------------------------------------------------------------------------------------------------------------------------------------------------------------------------------------------------------------------------------------------------------------------------------------------------------------------------------------------------------------------------------------------------------------------------------------------------------------------------------------------------------------------------------------------------------------------------------------------------------------------------------------------------------|----------------------------------------------------------------------------------------------------------------------------------------------------------------------------------------------------------------------------------------------------------------------------------------------------------------------------------------------------------------------------------------------------------------------------------------------------------------------------------------------------------------------------------------------------------------------------------------------------------------------------------------------------------------------------------------------------------------------------------------------------------------------------------------------------------------------------------------------------------------------------------------------------------------------------------------------------------------------------------------------------------------------------------------------------------------------------------------------------------------------------------------------------------------------------------------------------------------------------------------------------------------------------------------------------------------------------------------------------------------------------------------------------------------------------------------------------------------------------------------------------------------------------------------------------------------------------------------------------------------------------------------------------------------------------------------------------------------------------------------------------------------------------------------------------------------------------------------------------------------------------------------------------------------------------------------------------------------------------------------------------------------------------------------------------------------------------------------------------------------------------------------------------------------------------------------------------------------------------------------------------------------------------------------------------------------------------------------------------------------------------------------------------------------------------------------------------------------------------------|-------------------------------------------------------------------------------------------------------------------------------------------------------------------------------------------------------------------------------------------------------------------------------------------------------------------------------------------------------------------------------------------------------------------------------------------------------------------------------------------------------------------------------------------------------------------------------------------------------------------------------------------------------------------------------------------------------------------------------------------------------------------------------------------------------------------------------------------------------------------------------------------------------------------------------------------------------------------------------------------------------------------------------------------------------------------------------------------------------------------------------------------------------------------------------------------------------------------------------------------------------------------------------------------------------------------------------------------------------------------------------------------------------------------------------------------------------------------------------------------------------------------------------------------------------------------------------------------------------------------------------------------------------------------------------------------------------------------------------------------------------------------------------------------------------------------------------------------------------------------------------------------------------------------------------------------------------------------------------------------------------------------------------------------------------------------------------------------------------------------------------|
| 16-11-113-021-0000 | 3652 W OHIO ST | Owned by City - | RT-4 | 27 HUMBOLDT PARK | Unverified | - |
| | 623 N AVERS AVE | Owned by City - | RS-3 | 27 HUMBOLDT PARK | Unverified | |
| 17-07-329-017-0000 | 2215 W WARREN BLVD | Owned by City - | RT-4 | 27 NEAR WEST SIDE | Verified | 5/17/1994 - |
| 17-07-329-039-0000 | 2212 W MADISON ST | Owned by City Y | B1-3 | 27 NEAR WEST SIDE | Partially Verified | |
| 17-18-113-012-0000 | 2343 W ADAMS ST | Owned by City - | RM-5 | 27 NEAR WEST SIDE | Verified | 7/18/2014 - |
| 16-12-421-062-0000 | 2759 W WASHINGTON BLVD | Owned by City - | RT-4 | 27 EAST GARFIELD PARK | Verified | 3/4/1999 - |
| 16-12-421-065-0000 | 2753 W WASHINGTON BLVD | Owned by City - | RT-4 | 27 EAST GARFIELD PARK | Verified | 3/4/1999 - |
| 17-04-303-020-0000 | 1160 N LARRABEE ST | Owned by City - | C1-2 | 27 NEAR NORTH SIDE | Verified | 12/24/2003 - |
| 16-12-419-014-0000 | 2547 W MAYPOLE AVE | Owned by City - | M1-1 | 27 NEAR WEST SIDE | Verified | 5/3/1988 - |
| 16-02-329-045-0000 | 3734 W CHICAGO AVE | Owned by City - | B3-2 | 27 HUMBOLDT PARK | Unverified | - |
| 16-12-320-003-0000 | 3047 W LAKE ST | Owned by City - | M1-2 | 27 EAST GARFIELD PARK | Verified | 1/6/1999 - |
| 16-12-320-004-0000 | 3045 W LAKE ST | Owned by City - | M1-2 | 27 EAST GARFIELD PARK | Verified | 1/6/1999 - |
| 17-18-109-014-0000 | 2152 W ADAMS ST | Owned by City - | RM-5 | 27 NEAR WEST SIDE | Partially Verified | 11/18/1966 - |
| 17-18-117-030-0000 | 210 S HOYNE AVE | Owned by City - | RM-5 | 27 NEAR WEST SIDE | Verified | 11/4/1994 - |
| 16-13-108-031-0000 | 2938 W WILCOX ST | Owned by City - | RT-4 | 27 EAST GARFIELD PARK | Unverified | 11/4/1554 |
| | | | | | | - |
| 16-13-109-010-0000 | 2833 W MONROE ST | Owned by City - | RT-4 | 27 EAST GARFIELD PARK | Unverified | - |
| 16-12-427-011-0000 | 2541 W WARREN BLVD | Owned by City - | RT-4 | 27 NEAR WEST SIDE | Unverified | - |
| 16-13-201-014-0000 | 2626 W MONROE ST | Owned by City - | RM-5 | 27 EAST GARFIELD PARK | Unverified | - |
| 16-13-103-015-0000 | 2905 W MADISON ST | Owned by City - | C1-2 | 27 EAST GARFIELD PARK | Unverified | - |
| 16-13-103-040-0000 | 2900 W FIFTH AVE | Owned by City - | C1-2 | 27 EAST GARFIELD PARK | Unverified | - |
| 16-12-320-002-0000 | 3049 W LAKE ST | Owned by City - | M1-2 | 27 EAST GARFIELD PARK | Verified | 12/6/1998 - |
| 16-12-322-005-0000 | 2845 W LAKE ST | Owned by City - | M1-2 | 27 EAST GARFIELD PARK | Unverified | - |
| 16-13-106-010-0000 | 2821 W FIFTH AVE | Owned by City - | C1-2 | 27 EAST GARFIELD PARK | Unverified | - |
| 17-07-320-004-0000 | 2345 W MAYPOLE AVE | Owned by City - | C1-2 | 27 NEAR WEST SIDE | Unverified | - |
| 16-13-203-003-0000 | 2453 W MADISON ST | Owned by City - | B3-3 | 27 NEAR WEST SIDE | Unverified | - |
| 16-13-205-032-0000 | 2622 W WILCOX ST | Owned by City - | M1-2 | 27 EAST GARFIELD PARK | Unverified | - |
| 16-13-209-011-0000 | 2635 W WILCOX ST | Owned by City - | M1-2 | 27 EAST GARFIELD PARK | Unverified | - |
| 16-13-209-013-0000 | 2629 W WILCOX ST | Owned by City - | M1-2 | 27 EAST GARFIELD PARK | Unverified | = = |
| 16-13-209-014-0000 | 2621 W WILCOX ST | Owned by City - | M1-2 | 27 EAST GARFIELD PARK | Unverified | - |
| 16-12-312-021-0000 | 3118 W LAKE ST | Owned by City - | M1-3 | 27 EAST GARFIELD PARK | Unverified | _ |
| 16-12-312-035-0000 | 216 N ALBANY AVE | Owned by City - | RT-4 | 27 EAST GARFIELD PARK | Unverified | _ |
| 16-12-416-016-0000 | 2523 W LAKE ST | Owned by City - | PMD 4 | 27 NEAR WEST SIDE | Unverified | _ |
| 16-12-416-036-0000 | 2540 W MAYPOLE AVE | Owned by City - | PMD 4 | 27 NEAR WEST SIDE | Unverified | _ |
| 16-13-121-005-0000 | 2947 W JACKSON BLVD | Owned by City - | RT-4 | 27 EAST GARFIELD PARK | Unverified | |
| 16-12-416-011-0000 | 2547 W JACKSON BEVB 2547 W LAKE ST | | PMD 4 | 27 NEAR WEST SIDE | Partially Verified | 4/9/1986 - |
| 16-02-321-046-0000 | 902 N RIDGEWAY AVE | Owned by City - Owned by City - | RS-3 | 27 HUMBOLDT PARK | Unverified | 4/3/1380 - |
| | | , , | R3-3 B3-2 | 27 HUMBOLDT PARK | | - |
| 16-12-106-008-0000 | 525 N KEDZIE AVE | | | | Unverified | - |
| 16-11-123-004-0000 | 3713 W OHIO ST | Owned by City - | RT-4 | 27 HUMBOLDT PARK | Unverified | |
| 16-12-428-035-0000 | 2433 W WARREN BLVD | Owned by City - | RM-5 | 27 NEAR WEST SIDE | Partially Verified | 06/16/1888 - |
| 16-13-209-039-0000 | 2606 W ADAMS ST | Owned by City - | PD 843 | 27 EAST GARFIELD PARK | Unverified | - |
| 16-13-122-029-0000 | 2910 W VAN BUREN ST | Owned by City - | C1-3 | 27 EAST GARFIELD PARK | Verified | 12/12/1975 - |
| 16-11-202-001-0000 | 3457 W CHICAGO AVE | Owned by City - | B3-1 | 27 HUMBOLDT PARK | Unverified | = = |
| 16-12-416-042-0000 | 2526 W MAYPOLE AVE | Owned by City - | PMD 4 | 27 NEAR WEST SIDE | Unverified | - |
| 16-12-416-008-0000 | 2555 W LAKE ST | Owned by City - | PMD 4 | 27 NEAR WEST SIDE | Unverified | - |
| 16-11-207-019-0000 | 708 N KEDZIE AVE | Owned by City - | B3-2 | 27 HUMBOLDT PARK | Unverified | - |
| 16-12-416-051-0000 | 2567 W MAYPOLE AVE | Owned by City - | M1-1 | 27 NEAR WEST SIDE | Partially Verified | 7/15/2004 - |
| 16-12-317-010-0000 | 3131 W LAKE ST | Owned by City - | C3-1 | 27 EAST GARFIELD PARK | Unverified | - |
| 16-11-131-021-0000 | 413 N RIDGEWAY AVE | Owned by City - | RT-4 | 27 HUMBOLDT PARK | Partially Verified | 9/26/1979 - |
| 16-12-109-009-0000 | 425 N KEDZIE AVE | Owned by City - | B3-2 | 27 HUMBOLDT PARK | Partially Verified | 4/17/1995 - |
| 16-11-132-006-0000 | 445 N LAWNDALE AVE | Owned by City - | RT-4 | 27 HUMBOLDT PARK | Unverified | - |
| 16-11-226-006-0000 | 3433 W FRANKLIN BLVD | Owned by City - | RM-5 | 27 HUMBOLDT PARK | Verified | 3/19/1997 - |
| 16-11-132-004-0000 | 3653 W FERDINAND ST | Owned by City - | RT-4 | 27 HUMBOLDT PARK | Partially Verified | 3/30/1972 - |
| 16-11-124-030-0000 | 546 N MONTICELLO AVE | Owned by City - | RT-4 | 27 HUMBOLDT PARK | Unverified | - |
| 16-11-124-028-0000 | 552 N MONTICELLO AVE | Owned by City - | RT-4 | 27 HUMBOLDT PARK | Unverified | _ |
| 16-11-114-023-0000 | 652 N RIDGEWAY AVE | Owned by City - | RT-4 | 27 HUMBOLDT PARK | Unverified | _ |
| 16-11-210-041-0000 | 651 N ST LOUIS AVE | Owned by City - | RS-3 | 27 HUMBOLDT PARK | Partially Verified | 7/9/2018 - |
| 16-11-200-009-0000 | 731 N CENTRAL PARK AVE | | RT-4 | 27 HUMBOLDT PARK | Unverified | 7/3/2018 - |
| | | Owned by City - | RT-4 | 27 HUMBOLDT PARK | | - |
| 16-11-116-023-0000 | 3648 W OHIO ST | Owned by City - | RS-3 | 27 HUMBOLDT PARK | Unverified | |
| 16-12-108-011-0000 | 529 N ALBANY AVE | Owned by City - | | | Unverified | - |
| 16-12-307-005-0000 | 2848 W FULTON ST | Owned by City - | RT-4 | 27 EAST GARFIELD PARK | Unverified | - |
| 17-17-102-006-0000 | 1451 W MADISON ST | Owned by City Y | C2-2 | 27 NEAR WEST SIDE | Partially Verified | - |
| 17-17-102-024-0000 | 24 S LOOMIS ST | Owned by City Y | C2-2 | 27 NEAR WEST SIDE | Partially Verified | - |
| 17-17-102-041-0000 | 1416 W MONROE ST | Owned by City Y | C2-2 | 27 NEAR WEST SIDE | Partially Verified | - |
| 17-17-102-009-0000 | 1429 W MADISON ST | Owned by City Y | C2-2 | 27 NEAR WEST SIDE | Partially Verified | - |
| 17-18-103-025-0000 | 2055 W MADISON ST | Owned by City - | B1-3 | 27 NEAR WEST SIDE | Verified | 2/23/1990 - |
| 17-17-102-011-0000 | 1419 W MADISON ST | Owned by City Y | C2-2 | | Partially Verified | |
| 17-07-329-036-0000 | 2218 W MADISON ST | Owned by City Y | | 27 NEAR WEST SIDE | | |
| 17-17-102-018-0000 | | | RT-4 | 27 NEAR WEST SIDE | Partially Verified | - |
| 17-17-102-018-0000 | 1401 W MADISON ST | Owned by City Y | RT-4 C2-2 | 27 NEAR WEST SIDE 27 NEAR WEST SIDE | | |
| 16-13-202-002-0000 | 1401 W MADISON ST 2565 W MADISON ST | | | 27 NEAR WEST SIDE | Partially Verified | 10/22/1998 - |
| 16-13-202-002-0000 16-02-329-019-0000 | 2565 W MADISON ST 854 N RIDGEWAY AVE | Owned by City Y Owned by City - Owned by City - | C2-2 C1-2 RM-5 | 27 NEAR WEST SIDE 27 NEAR WEST SIDE 27 NEAR WEST SIDE 27 HUMBOLDT PARK | Partially Verified Partially Verified Verified Unverified | 10/22/1998 - |
| 16-13-202-002-0000 16-02-329-019-0000 16-12-320-006-0000 | 2565 W MADISON ST 854 N RIDGEWAY AVE 3035 W LAKE ST | Owned by City - Owned by City - Owned by City - Owned by City - | C2-2 C1-2 RM-5 M1-2 | 27 NEAR WEST SIDE 27 NEAR WEST SIDE 27 NEAR WEST SIDE 27 HUMBOLDT PARK 27 EAST GARFIELD PARK | Partially Verified Partially Verified Verified Unverified Verified | |
| 16-13-202-002-0000 16-02-329-019-0000 16-12-320-006-0000 16-02-313-036-0000 | 2565 W MADISON ST 854 N RIDGEWAY AVE 3035 W LAKE ST 1024 N RIDGEWAY AVE | Owned by City Y Owned by City - Owned by City - Owned by City - Owned by City - | C2-2 C1-2 RM-5 M1-2 RS-3 | 27 NEAR WEST SIDE 27 NEAR WEST SIDE 27 NEAR WEST SIDE 27 HUMBOLDT PARK 27 EAST GARFIELD PARK 27 HUMBOLDT PARK | Partially Verified Partially Verified Verified Unverified Verified Unverified Unverified | 10/22/1998 - - - 1/6/1999 - |
| 16-13-202-002-0000 16-02-329-019-0000 16-12-320-006-0000 | 2565 W MADISON ST 854 N RIDGEWAY AVE 3035 W LAKE ST 1024 N RIDGEWAY AVE 2120 W MONROE ST | Owned by City Y Owned by City - | C2-2 C1-2 RM-5 M1-2 RS-3 PD 575 | 27 NEAR WEST SIDE 27 NEAR WEST SIDE 27 NEAR WEST SIDE 27 HUMBOLDT PARK 27 EAST GARFIELD PARK | Partially Verified Partially Verified Verified Unverified Verified Unverified Partially Verified | 10/22/1998 - |
| 16-13-202-002-0000 16-02-329-019-0000 16-12-320-006-0000 16-02-313-036-0000 17-18-102-051-0000 16-13-201-008-0000 | 2565 W MADISON ST 884 N RIDGEWAY AVE 3035 W LAKE ST 1024 N RIDGEWAY AVE 2120 W MONROE ST 2662 W MONROE ST | Owned by City Y Owned by City - | C2-2 C1-2 RM-5 M1-2 RS-3 PD 575 RM-5 | 27 NEAR WEST SIDE 27 NEAR WEST SIDE 27 NEAR WEST SIDE 27 HUMBOLDT PARK 27 EAST GARFIELD PARK 27 HUMBOLDT PARK 27 NEAR WEST SIDE 27 EAST GARFIELD PARK | Partially Verified Partially Verified Verified Unverified Verified Unverified Partially Verified Unverified | 10/22/1998 - - - 1/6/1999 - |
| 16-13-202-002-0000 16-02-329-019-0000 16-12-320-006-0000 16-02-313-036-0000 17-18-102-051-0000 | 2565 W MADISON ST 854 N RIDGEWAY AVE 3035 W LAKE ST 1024 N RIDGEWAY AVE 2120 W MONROE ST | Owned by City Y Owned by City - | C2-2 C1-2 RM-5 M1-2 RS-3 PD 575 | 27 NEAR WEST SIDE 27 NEAR WEST SIDE 27 NEAR WEST SIDE 27 HUMBOLDT PARK 27 EAST GARFIELD PARK 27 HUMBOLDT PARK 27 HUMBOLDT PARK 27 NEAR WEST SIDE | Partially Verified Partially Verified Verified Unverified Verified Unverified Partially Verified | 10/22/1998 - - - 1/6/1999 - |
| 16-13-202-002-0000 16-02-329-019-0000 16-12-320-006-0000 16-02-313-036-0000 17-18-102-051-0000 16-13-201-008-0000 | 2565 W MADISON ST 884 N RIDGEWAY AVE 3035 W LAKE ST 1024 N RIDGEWAY AVE 2120 W MONROE ST 2662 W MONROE ST | Owned by City Y Owned by City - | C2-2 C1-2 RM-5 M1-2 RS-3 PD 575 RM-5 | 27 NEAR WEST SIDE 27 NEAR WEST SIDE 27 NEAR WEST SIDE 27 HUMBOLDT PARK 27 EAST GARFIELD PARK 27 HUMBOLDT PARK 27 NEAR WEST SIDE 27 EAST GARFIELD PARK | Partially Verified Partially Verified Verified Unverified Verified Unverified Partially Verified Unverified | 10/22/1998 - - - 1/6/1999 - |
| 16-13-202-002-0000 16-02-329-019-0000 16-12-320-006-0000 16-02-313-036-0000 17-18-102-051-0000 16-13-201-008-0000 16-13-103-011-0000 | 2565 W MADISON ST 854 N RIDGEWAY AVE 3035 W LAKE ST 1024 N RIDGEWAY AVE 2120 W MONROE ST 2662 W MONROE ST 2921 W MADISON ST | Owned by City Y Owned by City - | C2-2 C1-2 RM-5 M1-2 RS-3 PD 575 RM-5 C1-2 | 27 NEAR WEST SIDE 27 NEAR WEST SIDE 27 NEAR WEST SIDE 27 HUMBOLDT PARK 27 EAST GARFIELD PARK 27 NEAR WEST SIDE 27 HUMBOLDT PARK 27 NEAR WEST SIDE 27 EAST GARFIELD PARK 27 EAST GARFIELD PARK 27 EAST GARFIELD PARK | Partially Verified Partially Verified Verified Unverified Verified Unverified Partially Verified Unverified Unverified | 10/22/1998 - - - 1/6/1999 - |
| 16-13-202-002-0000 16-02-329-019-0000 16-12-320-006-0000 16-02-313-036-0000 17-18-102-051-0000 16-13-201-008-0000 16-13-103-011-0000 16-13-103-012-0000 | 2565 W MADISON ST 854 N RIDGEWAY AVE 3035 W LAKE ST 1024 N RIDGEWAY AVE 2120 W MONROE ST 2662 W MONROE ST 2921 W MADISON ST 2915 W MADISON ST | Owned by City | C2-2 C1-2 RM-5 M1-2 RS-3 PD 575 RM-5 C1-2 | 27 NEAR WEST SIDE 27 NEAR WEST SIDE 27 NEAR WEST SIDE 27 HUMBOLDT PARK 27 EAST GARFIELD PARK 27 HUMBOLDT PARK 27 NEAR WEST SIDE 27 EAST GARFIELD PARK | Partially Verified Partially Verified Verified Unverified Verified Unverified Unverified Unverified Unverified | 10/22/1998 - 1/6/1999 - 1/6/1999 - 4/6/1970 |
| 16-13-202-002-0000 16-02-329-019-0000 16-12-320-006-0000 16-02-313-036-0000 17-18-102-051-0000 16-13-201-008-0000 16-13-103-011-0000 16-13-103-011-0000 16-13-201-015-0000 | 2565 W MADISON ST 854 N RIDGEWAY AVE 3035 W LAKE ST 1024 N RIDGEWAY AVE 2120 W MONROE ST 2662 W MONROE ST 2921 W MADISON ST 2915 W MADISON ST 2624 W MONROE ST | Owned by City Y Owned by City - | C2-2 C1-2 RM-5 M1-2 RS-3 PD 575 RM-5 C1-2 C1-2 RM-5 | 27 NEAR WEST SIDE 27 NEAR WEST SIDE 27 NEAR WEST SIDE 27 HUMBOLDT PARK 27 EAST GARFIELD PARK 27 HUMBOLDT PARK 27 HEAR WEST SIDE 27 EAST GARFIELD PARK | Partially Verified Partially Verified Verified Unverified Verified Unverified Partially Verified Unverified Unverified Unverified Unverified Unverified Unverified Unverified | 10/22/1998 - 1/6/1999 - 1/6/1999 - 4/6/1970 |
| 16-13-202-002-0000 16-02-329-019-0000 16-12-320-006-0000 16-02-313-036-0000 17-18-102-051-0000 16-13-201-008-0000 16-13-103-011-0000 16-13-103-012-0000 16-13-103-014-0000 16-13-103-014-0000 | 2565 W MADISON ST 854 N RIDGEWAY AVE 3035 W LAKE ST 1024 N RIDGEWAY AVE 2120 W MONROE ST 2662 W MONROE ST 2921 W MADISON ST 2915 W MADISON ST 2915 W MADISON ST 2624 W MONROE ST 2999 W MADISON ST | Owned by City Y Owned by City - | C2-2 C1-2 RM-5 M1-2 RS-3 PD 575 RM-5 C1-2 C1-2 RM-5 C1-2 | 27 NEAR WEST SIDE 27 NEAR WEST SIDE 27 NEAR WEST SIDE 27 HUMBOLDT PARK 27 EAST GARFIELD PARK 27 NEAR WEST SIDE 27 HUMBOLDT PARK 27 NEAR WEST SIDE 27 EAST GARFIELD PARK | Partially Verified Partially Verified Verified Unverified Verified Unverified Partially Verified Unverified | 10/22/1998 - 1/6/1999 - 1/6/1999 - 4/6/1970 |
| 16-13-202-002-0000 16-02-329-019-0000 16-02-313-030-0000 17-18-102-051-0000 16-13-201-008-0000 16-13-103-011-0000 16-13-103-012-0000 16-13-103-011-0000 16-13-103-011-0000 16-13-201-015-0000 16-13-201-015-0000 16-13-202-000000 | 2565 W MADISON ST 854 N RIDGEWAY AVE 3035 W LAKE ST 1024 N RIDGEWAY AVE 2120 W MONROE ST 2662 W MONROE ST 2921 W MADISON ST 2915 W MADISON ST 2624 W MONROE ST 2909 W MADISON ST 2624 W MONROE ST 2909 W MONROE ST 2843 W LAKE ST | Owned by City 9 Owned by City - | C2-2 C1-2 RM-5 M1-2 RS-3 PD 575 RM-5 C1-2 C1-2 RM-5 C1-2 RM-5 M1-2 | 27 NEAR WEST SIDE 27 NEAR WEST SIDE 27 NEAR WEST SIDE 27 HUMBOLDT PARK 27 EAST GARFIELD PARK 27 HUMBOLDT PARK 27 HUMBOLDT PARK 27 NEAR WEST SIDE 27 EAST GARFIELD PARK | Partially Verified Partially Verified Verified Unverified Verified Unverified Partially Verified Unverified | 10/22/1998 - 1/6/1999 - 1/6/1999 - 4/6/1970 |
| 16-13-202-002-0000 16-02-329-019-0000 16-02-313-036-0000 17-18-102-051-0000 16-13-101-008-0000 16-13-103-011-0000 16-13-103-011-0000 16-13-103-012-0000 16-13-103-014-0000 16-13-201-016-0000 16-13-201-016-0000 16-13-201-016-0000 16-13-322-006-0000 16-13-103-046-0000 | 2565 W MADISON ST 854 N RIDGEWAY AVE 3035 W LAKE ST 1024 N RIDGEWAY AVE 2120 W MONROE ST 2662 W MONROE ST 2921 W MADISON ST 2915 W MADISON ST 2915 W MADISON ST 2924 W MONROE ST 2909 W MADISON ST 2622 W MONROE ST 2843 W LAKE ST 2957 W MADISON ST | Owned by City | C2-2 C1-2 RM-5 M1-2 RS-3 PD 575 RM-5 C1-2 C1-2 RM-5 C1-2 RM-5 C1-2 RM-5 C1-2 | 27 NEAR WEST SIDE 27 NEAR WEST SIDE 27 NEAR WEST SIDE 27 HUMBOLDT PARK 27 EAST GARFIELD PARK 27 HUMBOLDT PARK 27 NEAR WEST SIDE 28 EAST GARFIELD PARK 27 EAST GARFIELD PARK 27 EAST GARFIELD PARK 27 EAST GARFIELD PARK 28 EAST GARFIELD PARK 29 EAST GARFIELD PARK 21 EAST GARFIELD PARK 22 EAST GARFIELD PARK 23 EAST GARFIELD PARK 24 EAST GARFIELD PARK 25 EAST GARFIELD PARK 26 EAST GARFIELD PARK 27 EAST GARFIELD PARK 27 EAST GARFIELD PARK 28 EAST GARFIELD PARK 29 EAST GARFIELD PARK 21 EAST GARFIELD PARK 21 EAST GARFIELD PARK 21 EAST GARFIELD PARK 22 EAST GARFIELD PARK 23 EAST GARFIELD PARK 24 EAST GARFIELD PARK 25 EAST GARFIELD PARK 26 EAST GARFIELD PARK 27 EAST GARFIELD PARK | Partially Verified Partially Verified Verified Unverified Verified Unverified Unverified Unverified Unverified Unverified Unverified Unverified Unverified Unverified Unverified Unverified Unverified Unverified Unverified Unverified Unverified Unverified Unverified Unverified Unverified Unverified Unverified Unverified Unverified Unverified Unverified Unverified Unverified Unverified Unverified Unverified Unverified Unverified Unverified Unverified Unverified Unverified Unverified Unverified Unverified Unverified Unverified Unverified Unverified Unverified Unverified Unverified Unverified Unverified Unverified Unverified Unverified Unverified Unverified Unverified Unverified Unverified Unverified Unverified Unverified Unverified Unverified Unverified Unverified Unverified Unverified Unverified Unverified Unverified Unverified Unverified Unverified Unverified Unverified Unverified Unverified Unverified Unverified Unverified Unverified Unverified Unverified Unverified Unverified Unverified Unverified Unverified Unverified Unverified Unverified Unverified Unverified Unverified Unverified Unverified Unverified Unverified Unverified Unverified Unverified Unverified Unverified Unverified Unverified Unverified Unverified Unverified Unverified Unverified Unverified Unverified Unverified Unverified Unverified Unverified Unverified Unverified Unverified Unverified Unverified Unverified Unverified Unverified Unverified Unverified Unverified Unverified Unverified Unverified Unverified Unverified Unverified Unverified Unverified Unverified Unverified Unverified Unverified Unverified Unverified Unverified Unverified Unverified Unverified Unverified Unverified Unverified Unverified Unverified Unverified Unverified Unverified Unverified Unverified Unverified Unverified Unverified Unverified Unverified Unverified Unverified Unverified Unverified Unverified Unveri | 10/22/1998 - 1/6/1999 - 1/6/1999 - 4/6/1970 |
| 16-13-202-002-0000 16-02-329-019-0000 16-02-313-036-0000 17-18-102-051-0000 16-13-201-008-0000 16-13-103-011-0000 16-13-201-015-0000 16-13-201-015-0000 16-13-201-015-0000 16-13-201-015-0000 16-13-201-016-0000 16-13-201-016-0000 16-13-105-0010000 16-13-105-00100000000000000000000000000000 | 2565 W MADISON ST 854 N RIDGEWAY AVE 3035 W LAKE ST 1024 N RIDGEWAY AVE 2120 W MONROE ST 2662 W MONROE ST 2911 W MADISON ST 2915 W MADISON ST 2915 W MADISON ST 2624 W MONROE ST 2909 W MADISON ST 2622 W MONROE ST 2843 W LAKE ST 2855 W MADISON ST 2855 W MADISON ST | Owned by City | C2-2 C1-2 RM-5 M1-2 RS-3 PD 575 RM-5 C1-2 C1-2 RM-5 C1-2 RM-5 C1-2 RM-5 C1-2 | 27 NEAR WEST SIDE 27 NEAR WEST SIDE 27 NEAR WEST SIDE 27 NEAR WEST SIDE 27 HUMBOLDT PARK 27 EAST GARRIELD PARK 27 NEAR WEST SIDE 27 EAST GARRIELD PARK 28 EAST GARRIELD PARK 29 EAST GARRIELD PARK 21 EAST GARRIELD PARK 22 EAST GARRIELD PARK 23 EAST GARRIELD PARK 24 EAST GARRIELD PARK 25 EAST GARRIELD PARK 26 EAST GARRIELD PARK 27 EAST GARRIELD PARK 27 EAST GARRIELD PARK 28 EAST GARRIELD PARK 29 EAST GARRIELD PARK 21 EAST GARRIELD PARK 21 EAST GARRIELD PARK 21 EAST GARRIELD PARK | Partially Verified Partially Verified Verified Unverified Verified Unverified Partially Verified Unverified | 10/22/1998 - 1/6/1999 - 1/6/1999 - 4/6/1970 |
| 16-13-202-002-0000 16-02-329-019-0000 16-12-320-006-0000 16-02-313-036-0000 17-18-102-051-0000 16-13-103-011-0000 16-13-103-011-0000 16-13-103-011-0000 16-13-201-015-0000 16-13-201-015-0000 16-13-201-015-0000 16-13-103-014-0000 16-13-103-014-0000 16-13-103-010-0000 16-13-103-010-0000 17-07-319-016-0000 | 2565 W MADISON ST 854 N RIDGEWAY AVE 3035 W LAKE ST 1024 N RIDGEWAY AVE 2120 W MONROE ST 2662 W MONROE ST 2921 W MADISON ST 2915 W MADISON ST 2915 W MADISON ST 2624 W MONROE ST 2909 W MADISON ST 2624 W MONROE ST 2909 W MADISON ST 2622 W MONROE ST 2843 W LAKE ST 2957 W MADISON ST 2855 W MADISON ST 2007 W LAKE ST | Owned by City | C2-2 C1-2 RM-5 M1-2 RS-3 PD 575 RM-5 C1-2 C1-2 RM-5 C1-2 RM-5 C1-2 RM-5 C1-2 | 27 NEAR WEST SIDE 27 NEAR WEST SIDE 27 NEAR WEST SIDE 27 HUMBOLDT PARK 27 EAST GARFIELD PARK 27 HUMBOLDT PARK 27 NEAR WEST SIDE 28 EAST GARFIELD PARK 27 EAST GARFIELD PARK 27 EAST GARFIELD PARK 27 EAST GARFIELD PARK 28 EAST GARFIELD PARK 29 EAST GARFIELD PARK 21 EAST GARFIELD PARK 22 EAST GARFIELD PARK 23 EAST GARFIELD PARK 24 EAST GARFIELD PARK 25 EAST GARFIELD PARK 26 EAST GARFIELD PARK 27 EAST GARFIELD PARK 27 EAST GARFIELD PARK 28 EAST GARFIELD PARK 29 EAST GARFIELD PARK 21 EAST GARFIELD PARK 21 EAST GARFIELD PARK 21 EAST GARFIELD PARK 22 EAST GARFIELD PARK 23 EAST GARFIELD PARK 24 EAST GARFIELD PARK 25 EAST GARFIELD PARK 26 EAST GARFIELD PARK 27 EAST GARFIELD PARK | Partially Verified Partially Verified Verified Unverified Verified Unverified Unverified Unverified Unverified Unverified Unverified Unverified Unverified Unverified Unverified Unverified Unverified Unverified Unverified Unverified Unverified Unverified Unverified Unverified Unverified Unverified Unverified Unverified Unverified Unverified Unverified Unverified Unverified Unverified Unverified Unverified Unverified Unverified Unverified Unverified Unverified Unverified Unverified Unverified Unverified Unverified Unverified Unverified Unverified Unverified Unverified Unverified Unverified Unverified Unverified Unverified Unverified Unverified Unverified Unverified Unverified Unverified Unverified Unverified Unverified Unverified Unverified Unverified Unverified Unverified Unverified Unverified Unverified Unverified Unverified Unverified Unverified Unverified Unverified Unverified Unverified Unverified Unverified Unverified Unverified Unverified Unverified Unverified Unverified Unverified Unverified Unverified Unverified Unverified Unverified Unverified Unverified Unverified Unverified Unverified Unverified Unverified Unverified Unverified Unverified Unverified Unverified Unverified Unverified Unverified Unverified Unverified Unverified Unverified Unverified Unverified Unverified Unverified Unverified Unverified Unverified Unverified Unverified Unverified Unverified Unverified Unverified Unverified Unverified Unverified Unverified Unverified Unverified Unverified Unverified Unverified Unverified Unverified Unverified Unverified Unverified Unverified Unverified Unverified Unverified Unverified Unverified Unverified Unverified Unverified Unverified Unverified Unverified Unverified Unverified Unverified Unverified Unverified Unverified Unverified Unverified Unverified Unverified Unverified Unverified Unverified Unverified Unverified Unverified Unveri | 10/22/1998 - 1/6/1999 - 1/6/1999 - 4/6/1970 |
| 16-13-202-002-0000 16-02-329-019-0000 16-02-313-036-0000 17-18-102-051-0000 16-13-201-008-0000 16-13-103-011-0000 16-13-201-015-0000 16-13-201-015-0000 16-13-201-015-0000 16-13-201-015-0000 16-13-201-016-0000 16-13-201-016-0000 16-13-105-0010000 16-13-105-00100000000000000000000000000000 | 2565 W MADISON ST 854 N RIDGEWAY AVE 3035 W LAKE ST 1024 N RIDGEWAY AVE 2120 W MONROE ST 2662 W MONROE ST 2911 W MADISON ST 2915 W MADISON ST 2915 W MADISON ST 2624 W MONROE ST 2909 W MADISON ST 2622 W MONROE ST 2843 W LAKE ST 2855 W MADISON ST 2855 W MADISON ST | Owned by City | C2-2 C1-2 RM-5 M1-2 RS-3 PD 575 RM-5 C1-2 C1-2 RM-5 M1-2 C1-2 C1-2 C1-2 C1-2 C1-2 | 27 NEAR WEST SIDE 27 NEAR WEST SIDE 27 NEAR WEST SIDE 27 HUMBOLDT PARK 27 EAST GARFIELD PARK 27 HUMBOLDT PARK 27 HUMBOLDT PARK 27 HUMBOLDT PARK 27 EAST GARFIELD PARK 28 EAST GARFIELD PARK 29 EAST GARFIELD PARK 21 EAST GARFIELD PARK 22 EAST GARFIELD PARK 23 EAST GARFIELD PARK 24 EAST GARFIELD PARK 25 EAST GARFIELD PARK 26 EAST GARFIELD PARK 27 EAST GARFIELD PARK 28 EAST GARFIELD PARK 29 EAST GARFIELD PARK 21 EAST GA | Partially Verified Verified Verified Unverified | 10/22/1998 - 1/6/1999 - 1/6/1999 - 4/6/1970 |
| 16-13-202-002-0000 16-02-329-019-0000 16-02-313-036-0000 17-18-102-051-0000 16-13-103-011-0000 16-13-103-011-0000 16-13-103-011-0000 16-13-103-012-0000 16-13-103-014-0000 16-13-201-016-0000 16-13-201-016-0000 16-13-103-046-0000 16-13-105-001-00000 16-13-105-001-00000 16-13-105-001-00000 16-13-105-001-00000 16-12-427-053-00000 | 2565 W MADISON ST 854 N RIDGEWAY AVE 3035 W LAKE ST 1024 N RIDGEWAY AVE 2120 W MONROE ST 2662 W MONROE ST 2921 W MADISON ST 2915 W MADISON ST 2915 W MADISON ST 2924 W MONROE ST 2909 W MADISON ST 2622 W MONROE ST 2843 W LAKE ST 2957 W MADISON ST 2855 W MADISON ST 2855 W MADISON ST 2007 W LAKE ST 24 N CAMPBELL AVE | Owned by City | C2-2 C1-2 RM-5 M1-2 RS-3 PD 575 RM-5 C1-2 C1-2 RM-5 C1-2 RM-5 C1-2 C1-2 C1-2 C1-2 C1-2 C1-2 C1-2 C1-2 | 27 NEAR WEST SIDE 27 NEAR WEST SIDE 27 NEAR WEST SIDE 27 HUMBOLDT PARK 27 EAST GARFIELD PARK 27 NEAR WEST SIDE 27 HUMBOLDT PARK 27 NEAR WEST SIDE 27 EAST GARFIELD PARK 28 EAST GARFIELD PARK 29 EAST GARFIELD PARK 21 EAST GARFIELD PARK 22 EAST GARFIELD PARK 23 EAST GARFIELD PARK 24 EAST GARFIELD PARK 26 EAST GARFIELD PARK 27 EAST GARFIELD PARK 28 EAST GARFIELD PARK 29 EAST GARFIELD PARK 21 EAST GARFIELD PARK 21 EAST GARFIELD PARK 22 EAST GARFIELD PARK 23 EAST GARFIELD PARK 24 EAST GARFIELD PARK 25 EAST GARFIELD PARK 26 EAST GARFIELD PARK 27 EAST GARFIELD PARK 28 EAST GARFIELD PARK 29 EAST GARFIELD PARK 21 EAST GARFIELD PARK 21 EAST GARFIELD PARK 22 EAST GARFIELD PARK 23 EAST GARFIELD PARK 24 EAST GARFIELD PARK 25 EAST GARFIELD PARK 26 EAST GARFIELD PARK 27 EAST GARFIELD PARK 28 EAST GARFIELD PARK 29 EAST GARFIELD PARK 21 EAST GARFIELD PARK 21 EAST GARFIELD PARK 21 EAST GARFIELD PARK 21 EAST GARFIELD PARK 22 EAST GARFIELD PARK 23 EAST GARFIELD PARK 24 EAST GARFIELD PARK 25 EAST GARFIELD PARK 26 EAST GARFIELD PARK 27 EAST GARFIELD PARK 27 EAST GARFIELD PARK 28 EAST GARFIELD PARK 29 EAST GARFIELD PARK 21 EAST GARFIELD PARK 21 EAST GARFIELD PARK 21 EAST GARFIELD PARK 21 EAST GARFIELD PARK 22 EAST GARFIELD PARK 23 EAST GARFIELD PARK 24 EAST GARFIELD PARK 25 EAST GARFIELD PARK 26 EAST GARFIELD PARK 27 EAST GARFIELD PARK 27 EAST GARFIELD PARK 28 EAST GARFIELD PARK 29 EAST GARFIELD PARK 21 EAST | Partially Verified Verified Verified Unverified | 10/22/1998 - 1/6/1999 - 1/6/1999 - 1/6/1999 - 1/6/1990 - 1/6/1990 - 1/6/1990 - 1/6/1990 - 1/6/1990 - 1/6/1990 - 1/6/1990 - 1/6/1990 - 1/6/1990 - 1/6/1990 - 1/6/1990 - 1/6/1990 - 1/6/1990 - 1/6/1990 - 1/6/1990 - 1/6/1990 - 1/6/1990 - 1/6/1990 - 1/6/1990 - 1/6/1990 - 1/6/1990 - 1/6/1990 - 1/6/1990 - 1/6/1990 - 1/6/1990 - 1/6/1990 - 1/6/1990 - 1/6/1990 - 1/6/1990 - 1/6/1990 - 1/6/1990 - 1/6/1990 - 1/6/1990 - 1/6/1990 - 1/6/1990 - 1/6/1990 - 1/6/1990 - 1/6/1990 - 1/6/1990 - 1/6/1990 - 1/6/1990 - 1/6/1990 - 1/6/1990 - 1/6/1990 - 1/6/1990 - 1/6/1990 - 1/6/1990 - 1/6/1990 - 1/6/1990 - 1/6/1990 - 1/6/1990 - 1/6/1990 - 1/6/1990 - 1/6/1990 - 1/6/1990 - 1/6/1990 - 1/6/1990 - 1/6/1990 - 1/6/1990 - 1/6/1990 - 1/6/1990 - 1/6/1990 - 1/6/1990 - 1/6/1990 - 1/6/1990 - 1/6/1990 - 1/6/1990 - 1/6/1990 - 1/6/1990 - 1/6/1990 - 1/6/1990 - 1/6/1990 - 1/6/1990 - 1/6/1990 - 1/6/1990 - 1/6/1990 - 1/6/1990 - 1/6/1990 - 1/6/1990 - 1/6/1990 - 1/6/1990 - 1/6/1990 - 1/6/1990 - 1/6/1990 - 1/6/1990 - 1/6/1990 - 1/6/1990 - 1/6/1990 - 1/6/1990 - 1/6/1990 - 1/6/1990 - 1/6/1990 - 1/6/1990 - 1/6/1990 - 1/6/1990 - 1/6/1990 - 1/6/1990 - 1/6/1990 - 1/6/1990 - 1/6/1990 - 1/6/1990 - 1/6/1990 - 1/6/1990 - 1/6/1990 - 1/6/1990 - 1/6/1990 - 1/6/1990 - 1/6/1990 - 1/6/1990 - 1/6/1990 - 1/6/1990 - 1/6/1990 - 1/6/1990 - 1/6/1990 - 1/6/1990 - 1/6/1990 - 1/6/1990 - 1/6/1990 - 1/6/1990 - 1/6/1990 - 1/6/1990 - 1/6/1990 - 1/6/1990 - 1/6/1990 - 1/6/1990 - 1/6/1990 - 1/6/1990 - 1/6/1990 - 1/6/1990 - 1/6/1990 - 1/6/1990 - 1/6/1990 - 1/6/1990 - 1/6/1990 - 1/6/1990 - 1/6/1990 - 1/6/1990 - 1/6/1990 - 1/6/1990 - 1/6/1990 - 1/6/1990 - 1/6/1990 - 1/6/1990 - 1/6/1990 - 1/6/1990 - 1/6/1990 - 1/6/1990 - 1/6/1990 - 1/6/1990 - 1/6/1990 - 1/6/1990 - 1/6/1990 - 1/6/1990 - 1/6/1990 - 1/6/1990 - 1/6/1990 - 1/6/1990 - 1/6/1990 - 1/6/1990 - 1/6/1990 - 1/6/1990 - 1/6/1990 - 1/6/1990 - 1/6/1990 - 1/6/1990 - 1/6/1990 - 1/6/1990 - 1/6/1990 - 1/6/1990 - 1/6/1990 - 1/6/1990 - 1/6/1990 - 1/6/1990 - 1/6/1990 - 1/6/1990 - 1/6/1990 - 1/6/1990 - 1/6/1990 - 1/6/1990 - 1/6/1990 - 1/6/1990 - 1/6/1990 |
| 16-13-202-002-0000 16-02-329-019-0000 16-12-320-006-0000 16-02-313-036-0000 17-18-102-051-0000 16-13-103-011-0000 16-13-103-011-0000 16-13-103-011-0000 16-13-201-015-0000 16-13-201-015-0000 16-13-201-015-0000 16-13-103-014-0000 16-13-103-014-0000 16-13-103-010-0000 16-13-103-046-0000 16-13-103-046-0000 16-13-103-046-0000 16-13-103-040-0000 16-13-103-040-0000 16-13-103-040-0000 16-13-103-040-0000 16-13-103-040-0000 16-13-103-040-0000 16-13-103-040-0000 | 2565 W MADISON ST 854 N RIDGEWAY AVE 3035 W LAKE ST 1024 N RIDGEWAY AVE 2120 W MONROE ST 2662 W MONROE ST 2921 W MADISON ST 2915 W MADISON ST 2915 W MADISON ST 2952 W MONROE ST 2909 W MADISON ST 2624 W MONROE ST 2909 W MADISON ST 2622 W MONROE ST 2843 W LAKE ST 2957 W MADISON ST 2007 W LAKE ST 2007 W LAKE ST 24 N CAMPBELL AVE 2645 W WILCOX ST 214 N ALBANY AVE | Owned by City | C2-2 C1-2 RM-5 M1-2 RS-3 PD 575 RM-5 C1-2 C1-2 RM-5 C1-2 C1-2 C1-2 C1-2 C1-2 C1-2 C1-2 RM-1 M1-1 M1-1 M1-1 RT-4 | 27 NEAR WEST SIDE 27 NEAR WEST SIDE 27 NEAR WEST SIDE 27 HAMBOLDT PARK 27 EAST GARFIELD PARK 27 EAST GARFIELD PARK 27 NEAR WEST SIDE 27 EAST GARFIELD PARK 27 NEAR WEST SIDE 27 NEAR WEST SIDE 27 NEAR WEST SIDE 27 EAST GARFIELD PARK | Partially Verified Verified Verified Unverified | 10/22/1998 - 1/6/1999 - 1/6/1999 - 1/6/1999 - 1/6/1990 - 1/6/1990 - 1/6/1990 - 1/6/1990 - 1/6/1990 - 1/6/1990 - 1/6/1990 - 1/6/1990 - 1/6/1990 - 1/6/1990 - 1/6/1990 - 1/6/1990 - 1/6/1990 - 1/6/1990 - 1/6/1990 - 1/6/1990 - 1/6/1990 - 1/6/1990 - 1/6/1990 - 1/6/1990 - 1/6/1990 - 1/6/1990 - 1/6/1990 - 1/6/1990 - 1/6/1990 - 1/6/1990 - 1/6/1990 - 1/6/1990 - 1/6/1990 - 1/6/1990 - 1/6/1990 - 1/6/1990 - 1/6/1990 - 1/6/1990 - 1/6/1990 - 1/6/1990 - 1/6/1990 - 1/6/1990 - 1/6/1990 - 1/6/1990 - 1/6/1990 - 1/6/1990 - 1/6/1990 - 1/6/1990 - 1/6/1990 - 1/6/1990 - 1/6/1990 - 1/6/1990 - 1/6/1990 - 1/6/1990 - 1/6/1990 - 1/6/1990 - 1/6/1990 - 1/6/1990 - 1/6/1990 - 1/6/1990 - 1/6/1990 - 1/6/1990 - 1/6/1990 - 1/6/1990 - 1/6/1990 - 1/6/1990 - 1/6/1990 - 1/6/1990 - 1/6/1990 - 1/6/1990 - 1/6/1990 - 1/6/1990 - 1/6/1990 - 1/6/1990 - 1/6/1990 - 1/6/1990 - 1/6/1990 - 1/6/1990 - 1/6/1990 - 1/6/1990 - 1/6/1990 - 1/6/1990 - 1/6/1990 - 1/6/1990 - 1/6/1990 - 1/6/1990 - 1/6/1990 - 1/6/1990 - 1/6/1990 - 1/6/1990 - 1/6/1990 - 1/6/1990 - 1/6/1990 - 1/6/1990 - 1/6/1990 - 1/6/1990 - 1/6/1990 - 1/6/1990 - 1/6/1990 - 1/6/1990 - 1/6/1990 - 1/6/1990 - 1/6/1990 - 1/6/1990 - 1/6/1990 - 1/6/1990 - 1/6/1990 - 1/6/1990 - 1/6/1990 - 1/6/1990 - 1/6/1990 - 1/6/1990 - 1/6/1990 - 1/6/1990 - 1/6/1990 - 1/6/1990 - 1/6/1990 - 1/6/1990 - 1/6/1990 - 1/6/1990 - 1/6/1990 - 1/6/1990 - 1/6/1990 - 1/6/1990 - 1/6/1990 - 1/6/1990 - 1/6/1990 - 1/6/1990 - 1/6/1990 - 1/6/1990 - 1/6/1990 - 1/6/1990 - 1/6/1990 - 1/6/1990 - 1/6/1990 - 1/6/1990 - 1/6/1990 - 1/6/1990 - 1/6/1990 - 1/6/1990 - 1/6/1990 - 1/6/1990 - 1/6/1990 - 1/6/1990 - 1/6/1990 - 1/6/1990 - 1/6/1990 - 1/6/1990 - 1/6/1990 - 1/6/1990 - 1/6/1990 - 1/6/1990 - 1/6/1990 - 1/6/1990 - 1/6/1990 - 1/6/1990 - 1/6/1990 - 1/6/1990 - 1/6/1990 - 1/6/1990 - 1/6/1990 - 1/6/1990 - 1/6/1990 - 1/6/1990 - 1/6/1990 - 1/6/1990 - 1/6/1990 - 1/6/1990 - 1/6/1990 - 1/6/1990 - 1/6/1990 - 1/6/1990 - 1/6/1990 - 1/6/1990 - 1/6/1990 - 1/6/1990 - 1/6/1990 - 1/6/1990 - 1/6/1990 - 1/6/1990 - 1/6/1990 - 1/6/1990 - 1/6/1990 - 1/6/1990 - 1/6/1990 - 1/6/1990 |
| 16-13-202-002-0000 16-02-329-019-0000 16-02-313-036-0000 17-18-102-051-0000 16-13-103-011-0000 16-13-103-011-0000 16-13-103-011-0000 16-13-103-012-0000 16-13-103-012-0000 16-13-201-015-0000 16-13-201-016-0000 16-13-103-046-0000 16-13-105-001-00000 16-13-105-001-00000 16-13-105-001-00000 16-13-105-001-00000 16-13-105-001-00000 16-13-105-001-00000 16-13-209-007-00000 16-13-209-007-00000 16-13-223-000-00000 | 2565 W MADISON ST 854 N RIDGEWAY AVE 3035 W LAKE ST 1024 N RIDGEWAY AVE 2120 W MONROE ST 2662 W MONROE ST 2921 W MADISON ST 2915 W MADISON ST 2915 W MADISON ST 2924 W MONROE ST 2939 W MADISON ST 2622 W MONROE ST 2843 W LAKE ST 2957 W MADISON ST 2855 W MADISON ST 2855 W MADISON ST 2855 W MADISON ST 2007 W LAKE ST 24 N CAMPBELL AVE 2645 W WILCOX ST 214 N ALBANY AVE 2739 W GLADYS AVE | Owned by City | C2-2 C1-2 RM-5 M1-2 RS-3 PD 575 RM-5 C1-2 C1-2 RM-5 C1-2 C1-2 C1-2 C1-2 C1-2 C1-2 C1-2 C1-2 | 27 NEAR WEST SIDE 27 NEAR WEST SIDE 27 NEAR WEST SIDE 27 HUMBOLDT PARK 27 EAST GARFIELD PARK 27 HUMBOLDT PARK 27 NEAR WEST SIDE 28 FAST GARFIELD PARK 27 NEAR WEST SIDE 28 FAST GARFIELD PARK 27 EAST GARFIELD PARK 27 NEAR WEST SIDE 27 NEAR WEST SIDE 27 EAST GARFIELD PARK 28 FAST GARFIELD PARK 27 EAST GARFIELD PARK 28 FAST GARFIELD PARK 29 EAST GARFIELD PARK 21 EAST GARFIELD PARK | Partially Verified Verified Verified Unverified | 10/22/1998 - 1/6/1999 - 1/6/1999 - 1/6/1999 - 1/6/1990 - 1/6/1990 - 1/6/1990 - 1/6/1990 - 1/6/1990 - 1/6/1990 - 1/6/1990 - 1/6/1990 - 1/6/1990 - 1/6/1990 - 1/6/1990 - 1/6/1990 - 1/6/1990 - 1/6/1990 - 1/6/1990 - 1/6/1990 - 1/6/1990 - 1/6/1990 - 1/6/1990 - 1/6/1990 - 1/6/1990 - 1/6/1990 - 1/6/1990 - 1/6/1990 - 1/6/1990 - 1/6/1990 - 1/6/1990 - 1/6/1990 - 1/6/1990 - 1/6/1990 - 1/6/1990 - 1/6/1990 - 1/6/1990 - 1/6/1990 - 1/6/1990 - 1/6/1990 - 1/6/1990 - 1/6/1990 - 1/6/1990 - 1/6/1990 - 1/6/1990 - 1/6/1990 - 1/6/1990 - 1/6/1990 - 1/6/1990 - 1/6/1990 - 1/6/1990 - 1/6/1990 - 1/6/1990 - 1/6/1990 - 1/6/1990 - 1/6/1990 - 1/6/1990 - 1/6/1990 - 1/6/1990 - 1/6/1990 - 1/6/1990 - 1/6/1990 - 1/6/1990 - 1/6/1990 - 1/6/1990 - 1/6/1990 - 1/6/1990 - 1/6/1990 - 1/6/1990 - 1/6/1990 - 1/6/1990 - 1/6/1990 - 1/6/1990 - 1/6/1990 - 1/6/1990 - 1/6/1990 - 1/6/1990 - 1/6/1990 - 1/6/1990 - 1/6/1990 - 1/6/1990 - 1/6/1990 - 1/6/1990 - 1/6/1990 - 1/6/1990 - 1/6/1990 - 1/6/1990 - 1/6/1990 - 1/6/1990 - 1/6/1990 - 1/6/1990 - 1/6/1990 - 1/6/1990 - 1/6/1990 - 1/6/1990 - 1/6/1990 - 1/6/1990 - 1/6/1990 - 1/6/1990 - 1/6/1990 - 1/6/1990 - 1/6/1990 - 1/6/1990 - 1/6/1990 - 1/6/1990 - 1/6/1990 - 1/6/1990 - 1/6/1990 - 1/6/1990 - 1/6/1990 - 1/6/1990 - 1/6/1990 - 1/6/1990 - 1/6/1990 - 1/6/1990 - 1/6/1990 - 1/6/1990 - 1/6/1990 - 1/6/1990 - 1/6/1990 - 1/6/1990 - 1/6/1990 - 1/6/1990 - 1/6/1990 - 1/6/1990 - 1/6/1990 - 1/6/1990 - 1/6/1990 - 1/6/1990 - 1/6/1990 - 1/6/1990 - 1/6/1990 - 1/6/1990 - 1/6/1990 - 1/6/1990 - 1/6/1990 - 1/6/1990 - 1/6/1990 - 1/6/1990 - 1/6/1990 - 1/6/1990 - 1/6/1990 - 1/6/1990 - 1/6/1990 - 1/6/1990 - 1/6/1990 - 1/6/1990 - 1/6/1990 - 1/6/1990 - 1/6/1990 - 1/6/1990 - 1/6/1990 - 1/6/1990 - 1/6/1990 - 1/6/1990 - 1/6/1990 - 1/6/1990 - 1/6/1990 - 1/6/1990 - 1/6/1990 - 1/6/1990 - 1/6/1990 - 1/6/1990 - 1/6/1990 - 1/6/1990 - 1/6/1990 - 1/6/1990 - 1/6/1990 - 1/6/1990 - 1/6/1990 - 1/6/1990 - 1/6/1990 - 1/6/1990 - 1/6/1990 - 1/6/1990 - 1/6/1990 - 1/6/1990 - 1/6/1990 - 1/6/1990 - 1/6/1990 - 1/6/1990 - 1/6/1990 - 1/6/1990 - 1/6/1990 - 1/6/1990 - 1/6/1990 |
| 16-13-202-002-0000 16-02-329-019-0000 16-02-329-019-0000 16-02-313-036-0000 17-18-102-051-0000 16-13-103-011-0000 16-13-103-011-0000 16-13-103-012-0000 16-13-103-014-0000 16-13-103-014-0000 16-13-202-006-0000 16-13-103-046-0000 16-12-322-006-0000 16-13-103-046-0000 16-12-322-006-0000 16-12-322-006-0000 16-12-312-006-0000 16-12-312-006-0000 16-12-312-006-0000 16-13-3103-006-0000 16-13-3103-006-0000 16-13-3103-006-0000 16-13-3103-006-0000 | 2565 W MADISON ST 854 N RIDGEWAY AVE 3035 W LAKE ST 1024 N RIDGEWAY AVE 2120 W MONROE ST 2662 W MONROE ST 2921 W MADISON ST 2921 W MADISON ST 2624 W MONROE ST 2624 W MONROE ST 2622 W MONROE ST 2622 W MONROE ST 2843 W LAKE ST 2857 W MADISON ST 2624 W MONROE ST 2843 W LAKE ST 2957 W MADISON ST 2624 W MONROE ST 2855 W MADISON ST 2655 W MADISON ST 2007 W LAKE ST 24 N CAMPBELL AVE 2645 W WILCOX ST 214 N ALBANY AVE 2739 W GLADYS AVE 2936 W MADISON ST | Owned by City | C2-2 C1-2 RM-5 M1-2 RS-3 PD 575 RM-5 C1-2 C1-2 RM-5 C1-2 C1-2 C1-2 C1-2 C1-2 M1-1 M1-2 RT-4 RT-4 | 27 NEAR WEST SIDE 27 NEAR WEST SIDE 27 NEAR WEST SIDE 27 NEAR WEST SIDE 27 HUMBOLDT PARK 27 EAST GARRIELD PARK 27 EAST GARRIELD PARK 27 NEAR WEST SIDE 27 EAST GARRIELD PARK 27 EAST GARRIELD PARK 27 EAST GARRIELD PARK 27 EAST GARRIELD PARK 28 EAST GARRIELD PARK 29 EAST GARRIELD PARK 20 EAST GARRIELD PARK 21 EAST GARRIELD PARK 22 EAST GARRIELD PARK 23 EAST GARRIELD PARK 24 EAST GARRIELD PARK 25 EAST GARRIELD PARK 26 EAST GARRIELD PARK 27 EAST GARRIELD PARK 28 EAST GARRIELD PARK 29 EAST GARRIELD PARK 21 EAST GARRIELD PARK 22 EAST GARRIELD PARK 23 EAST GARRIELD PARK 24 EAST GARRIELD PARK 25 EAST GARRIELD PARK 26 EAST GARRIELD PARK 27 EAST GARRIELD PARK 27 EAST GARRIELD PARK 28 EAST GARRIELD PARK 29 EAST GARRIELD PARK 21 EAST GARRIELD PARK 21 EAST GARRIELD PARK 21 EAST GARRIELD PARK 22 EAST GARRIELD PARK 23 EAST GARRIELD PARK 24 EAST GARRIELD PARK 25 EAST GARRIELD PARK 26 EAST GARRIELD PARK 27 EAST GARRIELD PARK 28 EAST GARRIELD PARK 29 EAST GARRIELD PARK 21 EAST GARRIELD PARK 21 EAST GARRIELD PARK 21 EAST GARRIELD PARK 21 EAST GARRIELD PARK 22 EAST GARRIELD PARK 23 EAST GARRIELD PARK 24 EAST GARRIELD PARK 25 EAST GARRIELD PARK 26 EAST GARRIELD PARK 27 EAST GARRIELD PARK 27 EAST GARRIELD PARK 28 EAST GARRIELD PARK 29 EAST GARRIELD PARK 21 EAST GARRIELD PARK | Partially Verified Partially Verified Verified Unverified Verified Unverified Verified Unverified | 10/22/1998 - 1/6/1999 - 1/6/1999 - 1/6/1999 - 1/6/1990 - 1/6/1990 - 1/6/1990 - 1/6/1990 - 1/6/1990 - 1/6/1990 - 1/6/1990 - 1/6/1990 - 1/6/1990 - 1/6/1990 - 1/6/1990 - 1/6/1990 - 1/6/1990 - 1/6/1990 - 1/6/1990 - 1/6/1990 - 1/6/1990 - 1/6/1990 - 1/6/1990 - 1/6/1990 - 1/6/1990 - 1/6/1990 - 1/6/1990 - 1/6/1990 - 1/6/1990 - 1/6/1990 - 1/6/1990 - 1/6/1990 - 1/6/1990 - 1/6/1990 - 1/6/1990 - 1/6/1990 - 1/6/1990 - 1/6/1990 - 1/6/1990 - 1/6/1990 - 1/6/1990 - 1/6/1990 - 1/6/1990 - 1/6/1990 - 1/6/1990 - 1/6/1990 - 1/6/1990 - 1/6/1990 - 1/6/1990 - 1/6/1990 - 1/6/1990 - 1/6/1990 - 1/6/1990 - 1/6/1990 - 1/6/1990 - 1/6/1990 - 1/6/1990 - 1/6/1990 - 1/6/1990 - 1/6/1990 - 1/6/1990 - 1/6/1990 - 1/6/1990 - 1/6/1990 - 1/6/1990 - 1/6/1990 - 1/6/1990 - 1/6/1990 - 1/6/1990 - 1/6/1990 - 1/6/1990 - 1/6/1990 - 1/6/1990 - 1/6/1990 - 1/6/1990 - 1/6/1990 - 1/6/1990 - 1/6/1990 - 1/6/1990 - 1/6/1990 - 1/6/1990 - 1/6/1990 - 1/6/1990 - 1/6/1990 - 1/6/1990 - 1/6/1990 - 1/6/1990 - 1/6/1990 - 1/6/1990 - 1/6/1990 - 1/6/1990 - 1/6/1990 - 1/6/1990 - 1/6/1990 - 1/6/1990 - 1/6/1990 - 1/6/1990 - 1/6/1990 - 1/6/1990 - 1/6/1990 - 1/6/1990 - 1/6/1990 - 1/6/1990 - 1/6/1990 - 1/6/1990 - 1/6/1990 - 1/6/1990 - 1/6/1990 - 1/6/1990 - 1/6/1990 - 1/6/1990 - 1/6/1990 - 1/6/1990 - 1/6/1990 - 1/6/1990 - 1/6/1990 - 1/6/1990 - 1/6/1990 - 1/6/1990 - 1/6/1990 - 1/6/1990 - 1/6/1990 - 1/6/1990 - 1/6/1990 - 1/6/1990 - 1/6/1990 - 1/6/1990 - 1/6/1990 - 1/6/1990 - 1/6/1990 - 1/6/1990 - 1/6/1990 - 1/6/1990 - 1/6/1990 - 1/6/1990 - 1/6/1990 - 1/6/1990 - 1/6/1990 - 1/6/1990 - 1/6/1990 - 1/6/1990 - 1/6/1990 - 1/6/1990 - 1/6/1990 - 1/6/1990 - 1/6/1990 - 1/6/1990 - 1/6/1990 - 1/6/1990 - 1/6/1990 - 1/6/1990 - 1/6/1990 - 1/6/1990 - 1/6/1990 - 1/6/1990 - 1/6/1990 - 1/6/1990 - 1/6/1990 - 1/6/1990 - 1/6/1990 - 1/6/1990 - 1/6/1990 - 1/6/1990 - 1/6/1990 - 1/6/1990 - 1/6/1990 - 1/6/1990 - 1/6/1990 - 1/6/1990 - 1/6/1990 - 1/6/1990 - 1/6/1990 - 1/6/1990 - 1/6/1990 - 1/6/1990 - 1/6/1990 - 1/6/1990 - 1/6/1990 - 1/6/1990 - 1/6/1990 - 1/6/1990 - 1/6/1990 - 1/6/1990 - 1/6/1990 - 1/6/1990 - 1/6/1990 |
| 16-13-202-002-0000 16-02-329-019-0000 16-12-320-006-0000 16-02-313-036-0000 17-18-102-051-0000 16-13-103-011-0000 16-13-103-011-0000 16-13-103-011-0000 16-13-103-011-0000 16-13-201-015-0000 16-13-201-015-0000 16-13-103-014-0000 16-13-201-016-0000 16-13-103-0000 16-13-103-0000 16-13-103-0000 16-13-103-0000 16-13-103-00000 16-13-103-00000 16-13-23-00000 16-13-23-000000 16-13-23-0000000 16-12-107-012-0000 | 2565 W MADISON ST 854 N RIDGEWAY AVE 3035 W LAKE ST 1024 N RIDGEWAY AVE 2120 W MONROE ST 2662 W MONROE ST 2921 W MADISON ST 2915 W MADISON ST 2915 W MADISON ST 2952 W MONROE ST 2909 W MADISON ST 2624 W MONROE ST 2909 W MADISON ST 2624 W MONROE ST 2843 W LAKE ST 2957 W MADISON ST 2007 W LAKE ST 24 N CAMPBELL AVE 2645 W WILCOX ST 214 N ALBANY AVE 2739 W GLADYS AVE 2936 W MADISON ST 519 N TROY ST | Owned by City | C2-2 C1-2 RM-5 M1-2 RS-3 PD 575 RM-5 C1-2 C1-2 RM-5 C1-2 C1-2 C1-2 C1-2 C1-2 C1-2 M1-1 RT-4 RT-4 RT-4 C1-2 RT-4 RT-4 RT-4 RT-4 RT-4 C1-2 RS-3 | 27 NEAR WEST SIDE 27 NEAR WEST SIDE 27 NEAR WEST SIDE 27 HEAR WEST SIDE 27 HUMBOLDT PARK 27 EAST GARFIELD PARK 27 NEAR WEST SIDE 27 HUMBOLDT PARK 27 NEAR WEST SIDE 27 EAST GARFIELD PARK 28 EAST GARFIELD PARK 29 EAST GARFIELD PARK 21 EAST GARFIELD PARK 22 EAST GARFIELD PARK 23 EAST GARFIELD PARK 24 EAST GARFIELD PARK 25 EAST GARFIELD PARK 26 EAST GARFIELD PARK 27 EAST GARFIELD PARK 28 EAST GARFIELD PARK 28 EAST GARFIELD PARK 27 EAST GARFIELD PARK 28 EAST GARFIELD PARK 29 EAST GARFIELD PARK 21 EAST GARFIELD PARK 22 EAST GARFIELD PARK 23 EAST GARFIELD PARK 24 EAST GARFIELD PARK 25 EAST GARFIELD PARK 26 EAST GARFIELD PARK 27 EAST GARFIELD PARK 28 EAST GARFIELD PARK 29 EAST GARFIELD PARK 21 EAST GARFIELD PARK 22 EAST GARFIELD PARK 23 EAST GARFIELD PARK 24 EAST GARFIELD PARK 25 EAST GARFIELD PARK 26 EAST GARFIELD PARK 27 EAST GARFIELD PARK 27 EAST GARFIELD PARK 27 EAST GARFIELD PARK 27 EAST GARFIELD PARK 28 EAST GARFIELD PARK 29 EAST GARFIELD PARK 21 EAST GARF | Partially Verified Verified Verified Unverified | 10/22/1998 - 1/6/1999 - 1/6/1999 - 1/6/1999 - 1/6/1990 - 1/6/1990 - 1/6/1990 - 1/6/1990 - 1/6/1990 - 1/6/1990 - 1/6/1990 - 1/6/1990 - 1/6/1990 - 1/6/1990 - 1/6/1990 - 1/6/1990 - 1/6/1990 - 1/6/1990 - 1/6/1990 - 1/6/1990 - 1/6/1990 - 1/6/1990 - 1/6/1990 - 1/6/1990 - 1/6/1990 - 1/6/1990 - 1/6/1990 - 1/6/1990 - 1/6/1990 - 1/6/1990 - 1/6/1990 - 1/6/1990 - 1/6/1990 - 1/6/1990 - 1/6/1990 - 1/6/1990 - 1/6/1990 - 1/6/1990 - 1/6/1990 - 1/6/1990 - 1/6/1990 - 1/6/1990 - 1/6/1990 - 1/6/1990 - 1/6/1990 - 1/6/1990 - 1/6/1990 - 1/6/1990 - 1/6/1990 - 1/6/1990 - 1/6/1990 - 1/6/1990 - 1/6/1990 - 1/6/1990 - 1/6/1990 - 1/6/1990 - 1/6/1990 - 1/6/1990 - 1/6/1990 - 1/6/1990 - 1/6/1990 - 1/6/1990 - 1/6/1990 - 1/6/1990 - 1/6/1990 - 1/6/1990 - 1/6/1990 - 1/6/1990 - 1/6/1990 - 1/6/1990 - 1/6/1990 - 1/6/1990 - 1/6/1990 - 1/6/1990 - 1/6/1990 - 1/6/1990 - 1/6/1990 - 1/6/1990 - 1/6/1990 - 1/6/1990 - 1/6/1990 - 1/6/1990 - 1/6/1990 - 1/6/1990 - 1/6/1990 - 1/6/1990 - 1/6/1990 - 1/6/1990 - 1/6/1990 - 1/6/1990 - 1/6/1990 - 1/6/1990 - 1/6/1990 - 1/6/1990 - 1/6/1990 - 1/6/1990 - 1/6/1990 - 1/6/1990 - 1/6/1990 - 1/6/1990 - 1/6/1990 - 1/6/1990 - 1/6/1990 - 1/6/1990 - 1/6/1990 - 1/6/1990 - 1/6/1990 - 1/6/1990 - 1/6/1990 - 1/6/1990 - 1/6/1990 - 1/6/1990 - 1/6/1990 - 1/6/1990 - 1/6/1990 - 1/6/1990 - 1/6/1990 - 1/6/1990 - 1/6/1990 - 1/6/1990 - 1/6/1990 - 1/6/1990 - 1/6/1990 - 1/6/1990 - 1/6/1990 - 1/6/1990 - 1/6/1990 - 1/6/1990 - 1/6/1990 - 1/6/1990 - 1/6/1990 - 1/6/1990 - 1/6/1990 - 1/6/1990 - 1/6/1990 - 1/6/1990 - 1/6/1990 - 1/6/1990 - 1/6/1990 - 1/6/1990 - 1/6/1990 - 1/6/1990 - 1/6/1990 - 1/6/1990 - 1/6/1990 - 1/6/1990 - 1/6/1990 - 1/6/1990 - 1/6/1990 - 1/6/1990 - 1/6/1990 - 1/6/1990 - 1/6/1990 - 1/6/1990 - 1/6/1990 - 1/6/1990 - 1/6/1990 - 1/6/1990 - 1/6/1990 - 1/6/1990 - 1/6/1990 - 1/6/1990 - 1/6/1990 - 1/6/1990 - 1/6/1990 - 1/6/1990 - 1/6/1990 - 1/6/1990 - 1/6/1990 - 1/6/1990 - 1/6/1990 - 1/6/1990 - 1/6/1990 - 1/6/1990 - 1/6/1990 - 1/6/1990 - 1/6/1990 - 1/6/1990 - 1/6/1990 - 1/6/1990 - 1/6/1990 - 1/6/1990 - 1/6/1990 - 1/6/1990 - 1/6/1990 - 1/6/1990 |
| 16-13-202-002-0000 16-02-329-019-0000 16-02-313-036-0000 17-18-102-051-0000 16-13-103-011-0000 16-13-103-011-0000 16-13-103-011-0000 16-13-103-012-0000 16-13-103-014-0000 16-13-201-015-0000 16-13-201-016-0000 16-13-105-001-0000 16-13-105-001-0000 16-13-105-001-0000 16-13-105-001-0000 16-13-105-001-0000 16-12-320-00000 16-12-320-00000 16-12-330-034-0000 16-12-330-034-0000 16-12-113-019-0000 16-11-113-019-0000 | 2565 W MADISON ST 854 N RIDGEWAY AVE 3035 W LAKE ST 1024 N RIDGEWAY AVE 2120 W MONROE ST 2662 W MONROE ST 2951 W MADISON ST 2915 W MADISON ST 2915 W MADISON ST 29624 W MONROE ST 2999 W MADISON ST 2622 W MONROE ST 2999 W MADISON ST 2622 W MONROE ST 2843 W LAKE ST 2957 W MADISON ST 2007 W LAKE ST 24 N CAMPBELL AVE 2645 W WILCOX ST 214 N ALBANY AVE 2739 W GLADYS AVE 2936 W MADISON ST 199 N TROY ST 191 N TROY ST 1627 N AVERS AVE | Owned by City | C2-2 C1-2 RM-5 M1-2 RS-3 PD 575 RM-5 C1-2 C1-2 RM-5 C1-2 C1-2 C1-2 C1-2 C1-2 C1-2 C1-2 C1-2 | 27 NEAR WEST SIDE 27 NEAR WEST SIDE 27 NEAR WEST SIDE 27 HUMBOLDT PARK 27 EAST GARFIELD PARK 27 HUMBOLDT PARK 27 NEAR WEST SIDE 28 FAST GARFIELD PARK 27 NEAR WEST SIDE 28 FAST GARFIELD PARK 27 EAST GARFIELD PARK 28 FAST GARFIELD PARK 29 FAST GARFIELD PARK 21 EAST GARFIELD PARK 22 FAST GARFIELD PARK 23 FAST GARFIELD PARK 24 FAST GARFIELD PARK 25 FAST GARFIELD PARK 26 FAST GARFIELD PARK 27 EAST GARFIELD PARK 27 EAST GARFIELD PARK 28 FAST GARFIELD PARK 28 FAST GARFIELD PARK 29 FAST GARFIELD PARK 21 FAST GARFIELD PARK 21 FAST GARFIELD PARK 22 FAST GARFIELD PARK 23 FAST GARFIELD PARK 24 FAST GARFIELD PARK 26 FAST GARFIELD PARK 27 FAST GARFIELD PARK 27 FAST GARFIELD PARK 28 HUMBOLDT PARK 27 HUMBOLDT PARK | Partially Verified Verified Verified Verified Unverified Verified Unverified Verified Unverified | 10/22/1998 - 1/6/1999 - 1/6/1999 - 1/6/1999 - 1/6/1990 - 1/6/1990 - 1/6/1990 - 1/6/1990 - 1/6/1990 - 1/6/1990 - 1/6/1990 - 1/6/1990 - 1/6/1990 - 1/6/1990 - 1/6/1990 - 1/6/1990 - 1/6/1990 - 1/6/1990 - 1/6/1990 - 1/6/1990 - 1/6/1990 - 1/6/1990 - 1/6/1990 - 1/6/1990 - 1/6/1990 - 1/6/1990 - 1/6/1990 - 1/6/1990 - 1/6/1990 - 1/6/1990 - 1/6/1990 - 1/6/1990 - 1/6/1990 - 1/6/1990 - 1/6/1990 - 1/6/1990 - 1/6/1990 - 1/6/1990 - 1/6/1990 - 1/6/1990 - 1/6/1990 - 1/6/1990 - 1/6/1990 - 1/6/1990 - 1/6/1990 - 1/6/1990 - 1/6/1990 - 1/6/1990 - 1/6/1990 - 1/6/1990 - 1/6/1990 - 1/6/1990 - 1/6/1990 - 1/6/1990 - 1/6/1990 - 1/6/1990 - 1/6/1990 - 1/6/1990 - 1/6/1990 - 1/6/1990 - 1/6/1990 - 1/6/1990 - 1/6/1990 - 1/6/1990 - 1/6/1990 - 1/6/1990 - 1/6/1990 - 1/6/1990 - 1/6/1990 - 1/6/1990 - 1/6/1990 - 1/6/1990 - 1/6/1990 - 1/6/1990 - 1/6/1990 - 1/6/1990 - 1/6/1990 - 1/6/1990 - 1/6/1990 - 1/6/1990 - 1/6/1990 - 1/6/1990 - 1/6/1990 - 1/6/1990 - 1/6/1990 - 1/6/1990 - 1/6/1990 - 1/6/1990 - 1/6/1990 - 1/6/1990 - 1/6/1990 - 1/6/1990 - 1/6/1990 - 1/6/1990 - 1/6/1990 - 1/6/1990 - 1/6/1990 - 1/6/1990 - 1/6/1990 - 1/6/1990 - 1/6/1990 - 1/6/1990 - 1/6/1990 - 1/6/1990 - 1/6/1990 - 1/6/1990 - 1/6/1990 - 1/6/1990 - 1/6/1990 - 1/6/1990 - 1/6/1990 - 1/6/1990 - 1/6/1990 - 1/6/1990 - 1/6/1990 - 1/6/1990 - 1/6/1990 - 1/6/1990 - 1/6/1990 - 1/6/1990 - 1/6/1990 - 1/6/1990 - 1/6/1990 - 1/6/1990 - 1/6/1990 - 1/6/1990 - 1/6/1990 - 1/6/1990 - 1/6/1990 - 1/6/1990 - 1/6/1990 - 1/6/1990 - 1/6/1990 - 1/6/1990 - 1/6/1990 - 1/6/1990 - 1/6/1990 - 1/6/1990 - 1/6/1990 - 1/6/1990 - 1/6/1990 - 1/6/1990 - 1/6/1990 - 1/6/1990 - 1/6/1990 - 1/6/1990 - 1/6/1990 - 1/6/1990 - 1/6/1990 - 1/6/1990 - 1/6/1990 - 1/6/1990 - 1/6/1990 - 1/6/1990 - 1/6/1990 - 1/6/1990 - 1/6/1990 - 1/6/1990 - 1/6/1990 - 1/6/1990 - 1/6/1990 - 1/6/1990 - 1/6/1990 - 1/6/1990 - 1/6/1990 - 1/6/1990 - 1/6/1990 - 1/6/1990 - 1/6/1990 - 1/6/1990 - 1/6/1990 - 1/6/1990 - 1/6/1990 - 1/6/1990 - 1/6/1990 - 1/6/1990 - 1/6/1990 - 1/6/1990 - 1/6/1990 - 1/6/1990 - 1/6/1990 - 1/6/1990 - 1/6/1990 - 1/6/1990 - 1/6/1990 - 1/6/1990 |
| 16-13-202-002-0000 16-02-329-019-0000 16-02-329-019-0000 16-02-313-036-0000 17-18-102-051-0000 16-13-103-011-0000 16-13-103-011-0000 16-13-103-012-0000 16-13-103-014-0000 16-13-103-014-0000 16-13-103-046-0000 16-13-103-046-0000 16-13-103-046-0000 16-13-103-046-0000 16-13-103-046-0000 16-13-103-046-0000 16-13-103-046-0000 16-13-103-046-0000 16-13-103-046-0000 16-13-103-046-0000 16-13-103-046-0000 16-13-103-046-0000 16-13-103-046-0000 16-13-103-046-0000 16-11-113-019-0000 16-11-113-019-0000 16-11-113-019-0000 | 2565 W MADISON ST 854 N RIDGEWAY AVE 3035 W LAKE ST 1024 N RIDGEWAY AVE 2120 W MONROE ST 2662 W MONROE ST 2921 W MADISON ST 2921 W MADISON ST 2624 W MONROE ST 2624 W MONROE ST 2629 W MADISON ST 2622 W MONROE ST 2843 W LAKE ST 2957 W MADISON ST 2622 W MONROE ST 2057 W MADISON ST 2007 W LAKE ST 24 N CAMPBELL AVE 24 N CAMPBELL AVE 24 N CAMPBELL AVE 24 N ALBANY AVE 2739 W GLADYS AVE 2936 W MADISON ST 519 N TROY ST 527 N AVERS AVE 2551 W LAKE ST | Owned by City | C2-2 C1-2 RM-5 M1-2 RS-3 PD 575 RM-5 C1-2 C1-2 RM-5 C1-2 C1-2 C1-2 C1-2 C1-2 M1-1 M1-2 RT-4 RT-4 RT-4 RT-4 RT-4 RT-4 RT-4 RT-4 | 27 NEAR WEST SIDE 27 NEAR WEST SIDE 27 NEAR WEST SIDE 27 NEAR WEST SIDE 27 HUMBOLDT PARK 27 EAST GARRIELD PARK 27 HUMBOLDT PARK 27 NEAR WEST SIDE 27 EAST GARRIELD PARK 27 EAST GARRIELD PARK 27 EAST GARRIELD PARK 27 EAST GARRIELD PARK 28 EAST GARRIELD PARK 29 EAST GARRIELD PARK 20 EAST GARRIELD PARK 21 EAST GARRIELD PARK 22 EAST GARRIELD PARK 23 EAST GARRIELD PARK 24 EAST GARRIELD PARK 26 EAST GARRIELD PARK 27 EAST GARRIELD PARK 28 EAST GARRIELD PARK 29 NEAR WEST SIDE 21 EAST GARRIELD PARK 22 EAST GARRIELD PARK 23 EAST GARRIELD PARK 24 EAST GARRIELD PARK 25 EAST GARRIELD PARK 26 EAST GARRIELD PARK 27 EAST GARRIELD PARK 28 EAST GARRIELD PARK 29 EAST GARRIELD PARK 21 EAST GARRIELD PARK 27 HUMBOLDT PARK 28 HUMBOLDT PARK 27 HUMBOLDT PARK 28 HUMBOLDT PARK 27 NEAR WEST SIDE | Partially Verified Partially Verified Verified Unverified Verified Unverified Verified Unverified | 10/22/1998 - 1/6/1999 - 1/6/1999 - 1/6/1999 - 1/6/1990 - 1/6/1990 - 1/6/1990 - 1/6/1990 - 1/6/1990 - 1/6/1990 - 1/6/1990 - 1/6/1990 - 1/6/1990 - 1/6/1990 - 1/6/1990 - 1/6/1990 - 1/6/1990 - 1/6/1990 - 1/6/1990 - 1/6/1990 - 1/6/1990 - 1/6/1990 - 1/6/1990 - 1/6/1990 - 1/6/1990 - 1/6/1990 - 1/6/1990 - 1/6/1990 - 1/6/1990 - 1/6/1990 - 1/6/1990 - 1/6/1990 - 1/6/1990 - 1/6/1990 - 1/6/1990 - 1/6/1990 - 1/6/1990 - 1/6/1990 - 1/6/1990 - 1/6/1990 - 1/6/1990 - 1/6/1990 - 1/6/1990 - 1/6/1990 - 1/6/1990 - 1/6/1990 - 1/6/1990 - 1/6/1990 - 1/6/1990 - 1/6/1990 - 1/6/1990 - 1/6/1990 - 1/6/1990 - 1/6/1990 - 1/6/1990 - 1/6/1990 - 1/6/1990 - 1/6/1990 - 1/6/1990 - 1/6/1990 - 1/6/1990 - 1/6/1990 - 1/6/1990 - 1/6/1990 - 1/6/1990 - 1/6/1990 - 1/6/1990 - 1/6/1990 - 1/6/1990 - 1/6/1990 - 1/6/1990 - 1/6/1990 - 1/6/1990 - 1/6/1990 - 1/6/1990 - 1/6/1990 - 1/6/1990 - 1/6/1990 - 1/6/1990 - 1/6/1990 - 1/6/1990 - 1/6/1990 - 1/6/1990 - 1/6/1990 - 1/6/1990 - 1/6/1990 - 1/6/1990 - 1/6/1990 - 1/6/1990 - 1/6/1990 - 1/6/1990 - 1/6/1990 - 1/6/1990 - 1/6/1990 - 1/6/1990 - 1/6/1990 - 1/6/1990 - 1/6/1990 - 1/6/1990 - 1/6/1990 - 1/6/1990 - 1/6/1990 - 1/6/1990 - 1/6/1990 - 1/6/1990 - 1/6/1990 - 1/6/1990 - 1/6/1990 - 1/6/1990 - 1/6/1990 - 1/6/1990 - 1/6/1990 - 1/6/1990 - 1/6/1990 - 1/6/1990 - 1/6/1990 - 1/6/1990 - 1/6/1990 - 1/6/1990 - 1/6/1990 - 1/6/1990 - 1/6/1990 - 1/6/1990 - 1/6/1990 - 1/6/1990 - 1/6/1990 - 1/6/1990 - 1/6/1990 - 1/6/1990 - 1/6/1990 - 1/6/1990 - 1/6/1990 - 1/6/1990 - 1/6/1990 - 1/6/1990 - 1/6/1990 - 1/6/1990 - 1/6/1990 - 1/6/1990 - 1/6/1990 - 1/6/1990 - 1/6/1990 - 1/6/1990 - 1/6/1990 - 1/6/1990 - 1/6/1990 - 1/6/1990 - 1/6/1990 - 1/6/1990 - 1/6/1990 - 1/6/1990 - 1/6/1990 - 1/6/1990 - 1/6/1990 - 1/6/1990 - 1/6/1990 - 1/6/1990 - 1/6/1990 - 1/6/1990 - 1/6/1990 - 1/6/1990 - 1/6/1990 - 1/6/1990 - 1/6/1990 - 1/6/1990 - 1/6/1990 - 1/6/1990 - 1/6/1990 - 1/6/1990 - 1/6/1990 - 1/6/1990 - 1/6/1990 - 1/6/1990 - 1/6/1990 - 1/6/1990 - 1/6/1990 - 1/6/1990 - 1/6/1990 - 1/6/1990 - 1/6/1990 - 1/6/1990 - 1/6/1990 - 1/6/1990 - 1/6/1990 - 1/6/1990 - 1/6/1990 |
| 16-13-202-002-0000 16-02-329-019-0000 16-02-329-019-0000 16-02-313-036-0000 17-18-102-051-0000 16-13-201-008-0000 16-13-103-011-0000 16-13-103-011-0000 16-13-103-011-0000 16-13-201-015-0000 16-13-201-015-0000 16-13-201-016-0000 16-13-103-001-0000 16-13-105-001-0000 16-13-105-001-0000 16-13-105-001-0000 16-13-232-006-0000 16-13-232-006-0000 16-13-230-034-0000 16-11-113-019-0000 16-11-113-019-0000 16-11-113-019-0000 16-11-113-019-0000 16-11-113-019-0000 16-11-113-019-0000 16-11-113-019-0000 16-11-113-019-0000 16-11-113-019-0000 16-11-113-019-0000 16-11-113-019-0000 16-11-113-019-0000 16-11-113-019-0000 17-07-328-045-0000 | 2565 W MADISON ST 854 N RIDGEWAY AVE 3035 W LAKE ST 1024 N RIDGEWAY AVE 2120 W MONROE ST 2662 W MONROE ST 2921 W MADISON ST 2915 W MADISON ST 2915 W MADISON ST 29162 W MONROE ST 2909 W MADISON ST 2624 W MONROE ST 2843 W LAKE ST 2957 W MADISON ST 2627 W MONROE ST 2843 W LAKE ST 2957 W MADISON ST 2855 W MADISON ST 24 N CAMPBELL AVE 24 N CAMPBELL AVE 2645 W WILCOX ST 214 N ALBANY AVE 2739 W GLADYS AVE 2936 W MADISON ST 1519 N TROY ST 627 N AVERS AVE 2551 W LAKE ST 22551 W LAKE ST | Owned by City | C2-2 C1-2 RM-5 M1-2 RS-3 PD 575 RM-5 C1-2 C1-2 RM-5 C1-2 C1-2 C1-2 C1-2 C1-2 M1-1 RT-4 RT-4 C1-2 RT-4 RT-4 RT-4 C1-2 RS-3 RS-3 RS-3 RS-3 RS-3 RS-3 RS-3 RS-3 | 27 NEAR WEST SIDE 27 NEAR WEST SIDE 27 NEAR WEST SIDE 27 HEAR WEST SIDE 28 FAST GARFIELD PARK 27 NEAR WEST SIDE 27 EAST GARFIELD PARK 27 EAST GARFIELD PARK 28 FAST GARFIELD PARK 29 EAST GARFIELD PARK 20 EAST GARFIELD PARK 21 EAST GARFIELD PARK 22 EAST GARFIELD PARK 23 EAST GARFIELD PARK 24 EAST GARFIELD PARK 25 EAST GARFIELD PARK 26 EAST GARFIELD PARK 27 EAST GARFIELD PARK 28 EAST GARFIELD PARK 29 EAST GARFIELD PARK 21 EAST GARFIELD PARK 21 EAST GARFIELD PARK 22 EAST GARFIELD PARK 23 EAST GARFIELD PARK 24 EAST GARFIELD PARK 25 EAST GARFIELD PARK 26 EAST GARFIELD PARK 27 HUMBOLDT PARK 27 HUMBOLDT PARK 27 NEAR WEST SIDE 27 NEAR WEST SIDE 27 NEAR WEST SIDE 27 NEAR WEST SIDE | Partially Verified Verified Verified Unverified | 10/22/1998 - 1/6/1999 - 1/6/1999 - 1/6/1999 - 1/6/1990 - 1/6/1990 - 1/6/1990 - 1/6/1990 - 1/6/1990 - 1/6/1990 - 1/6/1990 - 1/6/1990 - 1/6/1990 - 1/6/1990 - 1/6/1990 - 1/6/1990 - 1/6/1990 - 1/6/1990 - 1/6/1990 - 1/6/1990 - 1/6/1990 - 1/6/1990 - 1/6/1990 - 1/6/1990 - 1/6/1990 - 1/6/1990 - 1/6/1990 - 1/6/1990 - 1/6/1990 - 1/6/1990 - 1/6/1990 - 1/6/1990 - 1/6/1990 - 1/6/1990 - 1/6/1990 - 1/6/1990 - 1/6/1990 - 1/6/1990 - 1/6/1990 - 1/6/1990 - 1/6/1990 - 1/6/1990 - 1/6/1990 - 1/6/1990 - 1/6/1990 - 1/6/1990 - 1/6/1990 - 1/6/1990 - 1/6/1990 - 1/6/1990 - 1/6/1990 - 1/6/1990 - 1/6/1990 - 1/6/1990 - 1/6/1990 - 1/6/1990 - 1/6/1990 - 1/6/1990 - 1/6/1990 - 1/6/1990 - 1/6/1990 - 1/6/1990 - 1/6/1990 - 1/6/1990 - 1/6/1990 - 1/6/1990 - 1/6/1990 - 1/6/1990 - 1/6/1990 - 1/6/1990 - 1/6/1990 - 1/6/1990 - 1/6/1990 - 1/6/1990 - 1/6/1990 - 1/6/1990 - 1/6/1990 - 1/6/1990 - 1/6/1990 - 1/6/1990 - 1/6/1990 - 1/6/1990 - 1/6/1990 - 1/6/1990 - 1/6/1990 - 1/6/1990 - 1/6/1990 - 1/6/1990 - 1/6/1990 - 1/6/1990 - 1/6/1990 - 1/6/1990 - 1/6/1990 - 1/6/1990 - 1/6/1990 - 1/6/1990 - 1/6/1990 - 1/6/1990 - 1/6/1990 - 1/6/1990 - 1/6/1990 - 1/6/1990 - 1/6/1990 - 1/6/1990 - 1/6/1990 - 1/6/1990 - 1/6/1990 - 1/6/1990 - 1/6/1990 - 1/6/1990 - 1/6/1990 - 1/6/1990 - 1/6/1990 - 1/6/1990 - 1/6/1990 - 1/6/1990 - 1/6/1990 - 1/6/1990 - 1/6/1990 - 1/6/1990 - 1/6/1990 - 1/6/1990 - 1/6/1990 - 1/6/1990 - 1/6/1990 - 1/6/1990 - 1/6/1990 - 1/6/1990 - 1/6/1990 - 1/6/1990 - 1/6/1990 - 1/6/1990 - 1/6/1990 - 1/6/1990 - 1/6/1990 - 1/6/1990 - 1/6/1990 - 1/6/1990 - 1/6/1990 - 1/6/1990 - 1/6/1990 - 1/6/1990 - 1/6/1990 - 1/6/1990 - 1/6/1990 - 1/6/1990 - 1/6/1990 - 1/6/1990 - 1/6/1990 - 1/6/1990 - 1/6/1990 - 1/6/1990 - 1/6/1990 - 1/6/1990 - 1/6/1990 - 1/6/1990 - 1/6/1990 - 1/6/1990 - 1/6/1990 - 1/6/1990 - 1/6/1990 - 1/6/1990 - 1/6/1990 - 1/6/1990 - 1/6/1990 - 1/6/1990 - 1/6/1990 - 1/6/1990 - 1/6/1990 - 1/6/1990 - 1/6/1990 - 1/6/1990 - 1/6/1990 - 1/6/1990 - 1/6/1990 - 1/6/1990 - 1/6/1990 - 1/6/1990 - 1/6/1990 - 1/6/1990 - 1/6/1990 - 1/6/1990 - 1/6/1990 - 1/6/1990 - 1/6/1990 - 1/6/1990 |
| 16-13-202-002-0000 16-02-329-019-0000 16-02-329-019-0000 16-02-313-036-0000 17-18-102-051-0000 16-13-103-011-0000 16-13-103-011-0000 16-13-103-012-0000 16-13-103-012-0000 16-13-201-015-0000 16-13-201-016-0000 16-13-201-016-0000 16-13-105-001-0000 16-13-105-001-0000 16-13-105-001-0000 16-13-105-001-0000 16-12-320-00000 16-13-209-007-0000 16-12-330-034-0000 16-12-330-034-0000 16-12-416-009-0000 16-12-416-009-0000 16-12-416-009-0000 16-17-07-328-045-0000 16-13-209-038-0000 | 2565 W MADISON ST 854 N RIDGEWAY AVE 3035 W LAKE ST 1024 N RIDGEWAY AVE 2120 W MONROE ST 2662 W MONROE ST 2951 W MADISON ST 2915 W MADISON ST 2915 W MADISON ST 29624 W MONROE ST 2999 W MADISON ST 2622 W MONROE ST 2999 W MADISON ST 2622 W MONROE ST 2843 W LAKE ST 2957 W MADISON ST 2007 W LAKE ST 24 N CAMPBELL AVE 2645 W WILCOX ST 214 N ALBANY AVE 2739 W GLADYS AVE 2936 W MADISON ST 199 N TROY ST 627 N AVERS AVE 2551 W LAKE ST 2339 W WARREN BLVD 2608 W ADAMS ST | Owned by City | C2-2 C1-2 RM-5 M1-2 RS-3 PD 575 RM-5 C1-2 C1-2 C1-2 C1-2 C1-2 C1-2 C1-2 C1-2 | 27 NEAR WEST SIDE 27 NEAR WEST SIDE 27 NEAR WEST SIDE 27 NEAR WEST SIDE 27 HUMBOLDT PARK 27 EAST GARFIELD PARK 27 NEAR WEST SIDE 28 HUMBOLDT PARK 27 NEAR WEST SIDE 28 EAST GARFIELD PARK 27 EAST GARFIELD PARK 27 EAST GARFIELD PARK 27 EAST GARFIELD PARK 27 EAST GARFIELD PARK 28 EAST GARFIELD PARK 29 EAST GARFIELD PARK 20 EAST GARFIELD PARK 21 EAST GARFIELD PARK 22 EAST GARFIELD PARK 23 EAST GARFIELD PARK 24 EAST GARFIELD PARK 25 EAST GARFIELD PARK 26 EAST GARFIELD PARK 27 EAST GARFIELD PARK 28 EAST GARFIELD PARK 27 EAST GARFIELD PARK 28 EAST GARFIELD PARK 27 EAST GARFIELD PARK 27 EAST GARFIELD PARK 27 HUMBOLDT PARK 27 HUMBOLDT PARK 27 HUMBOLDT PARK 27 NEAR WEST SIDE 28 NEAR WEST SIDE | Partially Verified Verified Verified Unverified | 10/22/1998 - 1/6/1999 - 1/6/1999 - 1/6/1999 - 1/6/1990 - 1/6/1990 - 1/6/1990 - 1/6/1990 - 1/6/1990 - 1/6/1990 - 1/6/1990 - 1/6/1990 - 1/6/1990 - 1/6/1990 - 1/6/1990 - 1/6/1990 - 1/6/1990 - 1/6/1990 - 1/6/1990 - 1/6/1990 - 1/6/1990 - 1/6/1990 - 1/6/1990 - 1/6/1990 - 1/6/1990 - 1/6/1990 - 1/6/1990 - 1/6/1990 - 1/6/1990 - 1/6/1990 - 1/6/1990 - 1/6/1990 - 1/6/1990 - 1/6/1990 - 1/6/1990 - 1/6/1990 - 1/6/1990 - 1/6/1990 - 1/6/1990 - 1/6/1990 - 1/6/1990 - 1/6/1990 - 1/6/1990 - 1/6/1990 - 1/6/1990 - 1/6/1990 - 1/6/1990 - 1/6/1990 - 1/6/1990 - 1/6/1990 - 1/6/1990 - 1/6/1990 - 1/6/1990 - 1/6/1990 - 1/6/1990 - 1/6/1990 - 1/6/1990 - 1/6/1990 - 1/6/1990 - 1/6/1990 - 1/6/1990 - 1/6/1990 - 1/6/1990 - 1/6/1990 - 1/6/1990 - 1/6/1990 - 1/6/1990 - 1/6/1990 - 1/6/1990 - 1/6/1990 - 1/6/1990 - 1/6/1990 - 1/6/1990 - 1/6/1990 - 1/6/1990 - 1/6/1990 - 1/6/1990 - 1/6/1990 - 1/6/1990 - 1/6/1990 - 1/6/1990 - 1/6/1990 - 1/6/1990 - 1/6/1990 - 1/6/1990 - 1/6/1990 - 1/6/1990 - 1/6/1990 - 1/6/1990 - 1/6/1990 - 1/6/1990 - 1/6/1990 - 1/6/1990 - 1/6/1990 - 1/6/1990 - 1/6/1990 - 1/6/1990 - 1/6/1990 - 1/6/1990 - 1/6/1990 - 1/6/1990 - 1/6/1990 - 1/6/1990 - 1/6/1990 - 1/6/1990 - 1/6/1990 - 1/6/1990 - 1/6/1990 - 1/6/1990 - 1/6/1990 - 1/6/1990 - 1/6/1990 - 1/6/1990 - 1/6/1990 - 1/6/1990 - 1/6/1990 - 1/6/1990 - 1/6/1990 - 1/6/1990 - 1/6/1990 - 1/6/1990 - 1/6/1990 - 1/6/1990 - 1/6/1990 - 1/6/1990 - 1/6/1990 - 1/6/1990 - 1/6/1990 - 1/6/1990 - 1/6/1990 - 1/6/1990 - 1/6/1990 - 1/6/1990 - 1/6/1990 - 1/6/1990 - 1/6/1990 - 1/6/1990 - 1/6/1990 - 1/6/1990 - 1/6/1990 - 1/6/1990 - 1/6/1990 - 1/6/1990 - 1/6/1990 - 1/6/1990 - 1/6/1990 - 1/6/1990 - 1/6/1990 - 1/6/1990 - 1/6/1990 - 1/6/1990 - 1/6/1990 - 1/6/1990 - 1/6/1990 - 1/6/1990 - 1/6/1990 - 1/6/1990 - 1/6/1990 - 1/6/1990 - 1/6/1990 - 1/6/1990 - 1/6/1990 - 1/6/1990 - 1/6/1990 - 1/6/1990 - 1/6/1990 - 1/6/1990 - 1/6/1990 - 1/6/1990 - 1/6/1990 - 1/6/1990 - 1/6/1990 - 1/6/1990 - 1/6/1990 - 1/6/1990 - 1/6/1990 - 1/6/1990 - 1/6/1990 - 1/6/1990 - 1/6/1990 - 1/6/1990 - 1/6/1990 - 1/6/1990 - 1/6/1990 - 1/6/1990 - 1/6/1990 |
| 16-13-202-002-0000 16-02-329-019-0000 16-02-329-019-0000 16-02-313-036-0000 17-18-102-051-0000 16-13-103-011-0000 16-13-103-011-0000 16-13-103-011-0000 16-13-103-011-0000 16-13-103-011-0000 16-13-103-014-0000 16-13-103-014-0000 16-13-103-046-0000 16-13-103-046-0000 16-13-103-046-0000 16-13-103-046-0000 16-13-103-046-0000 16-13-103-046-0000 16-13-103-046-0000 16-13-103-046-0000 16-13-103-046-0000 16-13-103-046-0000 16-13-103-046-0000 16-13-234-046-0000 16-13-103-046-0000 16-13-103-046-0000 16-13-103-046-0000 16-13-103-046-0000 16-13-103-046-0000 16-13-103-046-0000 16-13-103-046-0000 16-13-103-046-0000 16-13-103-046-0000 16-13-103-046-0000 16-13-103-046-0000 16-13-103-046-0000 16-13-103-046-00000 16-13-103-046-0000 16-13-103-046-0000 16-13-103-046-0000 16-13-103-046-0000 16-13-103-046-0000 16-13-103-046-0000 16-13-103-046-0000 | 2565 W MADISON ST 854 N RIDGEWAY AVE 3035 W LAKE ST 1024 N RIDGEWAY AVE 2120 W MONROE ST 2662 W MONROE ST 2921 W MADISON ST 2921 W MADISON ST 2624 W MONROE ST 2624 W MONROE ST 2628 W MONROE ST 2629 W MONROE ST 2622 W MONROE ST 2622 W MONROE ST 2622 W MADISON ST 2622 W MADISON ST 2622 W MADISON ST 2622 W MADISON ST 243 W LAKE ST 2957 W MADISON ST 2007 W LAKE ST 24 N CAMPBELL AVE 245 W WILCOX ST 214 N ALBANY AVE 2739 W GLADYS AVE 2936 W MADISON ST 519 N TROY ST 627 N AVERS AVE 2551 W LAKE ST 2339 W WARREN BLVD 2608 W ADAMS ST 2527 W LAKE ST | Owned by City | C2-2 C1-2 RM-5 M1-2 RS-3 PD 575 RM-5 C1-2 RM-5 C1-2 RM-5 C1-2 C1-2 C1-2 C1-2 C1-2 M1-1 M1-2 RT-4 RT-4 RT-4 RT-4 PD 843 PMD 4 | 27 NEAR WEST SIDE 27 NEAR WEST SIDE 27 NEAR WEST SIDE 27 NEAR WEST SIDE 27 HUMBOLDT PARK 27 EAST GARRIELD PARK 27 EAST GARRIELD PARK 27 NEAR WEST SIDE 27 EAST GARRIELD PARK 27 EAST GARRIELD PARK 28 EAST GARRIELD PARK 29 EAST GARRIELD PARK 20 EAST GARRIELD PARK 20 EAST GARRIELD PARK 21 EAST GARRIELD PARK 22 EAST GARRIELD PARK 23 EAST GARRIELD PARK 24 EAST GARRIELD PARK 26 EAST GARRIELD PARK 27 EAST GARRIELD PARK 28 EAST GARRIELD PARK 29 EAST GARRIELD PARK 21 EAST GARRIELD PARK 22 EAST GARRIELD PARK 23 EAST GARRIELD PARK 24 EAST GARRIELD PARK 25 EAST GARRIELD PARK 26 EAST GARRIELD PARK 27 EAST GARRIELD PARK 28 EAST GARRIELD PARK 29 EAST GARRIELD PARK 21 EAST GARRIELD PARK 22 EAST GARRIELD PARK 23 HUMBOLDT PARK 24 HUMBOLDT PARK 25 NEAR WEST SIDE 26 NEAR WEST SIDE 27 NEAR WEST SIDE 27 NEAR WEST SIDE 27 NEAR WEST SIDE | Partially Verified Partially Verified Verified Unverified Unverified Verified Unverified | 10/22/1998 - 1/6/1999 - 1/6/1999 - 1/6/1999 - 1/6/1990 - 1/6/1990 - 1/6/1990 - 1/6/1990 - 1/6/1990 - 1/6/1990 - 1/6/1990 - 1/6/1990 - 1/6/1990 - 1/6/1990 - 1/6/1990 - 1/6/1990 - 1/6/1990 - 1/6/1990 - 1/6/1990 - 1/6/1990 - 1/6/1990 - 1/6/1990 - 1/6/1990 - 1/6/1990 - 1/6/1990 - 1/6/1990 - 1/6/1990 - 1/6/1990 - 1/6/1990 - 1/6/1990 - 1/6/1990 - 1/6/1990 - 1/6/1990 - 1/6/1990 - 1/6/1990 - 1/6/1990 - 1/6/1990 - 1/6/1990 - 1/6/1990 - 1/6/1990 - 1/6/1990 - 1/6/1990 - 1/6/1990 - 1/6/1990 - 1/6/1990 - 1/6/1990 - 1/6/1990 - 1/6/1990 - 1/6/1990 - 1/6/1990 - 1/6/1990 - 1/6/1990 - 1/6/1990 - 1/6/1990 - 1/6/1990 - 1/6/1990 - 1/6/1990 - 1/6/1990 - 1/6/1990 - 1/6/1990 - 1/6/1990 - 1/6/1990 - 1/6/1990 - 1/6/1990 - 1/6/1990 - 1/6/1990 - 1/6/1990 - 1/6/1990 - 1/6/1990 - 1/6/1990 - 1/6/1990 - 1/6/1990 - 1/6/1990 - 1/6/1990 - 1/6/1990 - 1/6/1990 - 1/6/1990 - 1/6/1990 - 1/6/1990 - 1/6/1990 - 1/6/1990 - 1/6/1990 - 1/6/1990 - 1/6/1990 - 1/6/1990 - 1/6/1990 - 1/6/1990 - 1/6/1990 - 1/6/1990 - 1/6/1990 - 1/6/1990 - 1/6/1990 - 1/6/1990 - 1/6/1990 - 1/6/1990 - 1/6/1990 - 1/6/1990 - 1/6/1990 - 1/6/1990 - 1/6/1990 - 1/6/1990 - 1/6/1990 - 1/6/1990 - 1/6/1990 - 1/6/1990 - 1/6/1990 - 1/6/1990 - 1/6/1990 - 1/6/1990 - 1/6/1990 - 1/6/1990 - 1/6/1990 - 1/6/1990 - 1/6/1990 - 1/6/1990 - 1/6/1990 - 1/6/1990 - 1/6/1990 - 1/6/1990 - 1/6/1990 - 1/6/1990 - 1/6/1990 - 1/6/1990 - 1/6/1990 - 1/6/1990 - 1/6/1990 - 1/6/1990 - 1/6/1990 - 1/6/1990 - 1/6/1990 - 1/6/1990 - 1/6/1990 - 1/6/1990 - 1/6/1990 - 1/6/1990 - 1/6/1990 - 1/6/1990 - 1/6/1990 - 1/6/1990 - 1/6/1990 - 1/6/1990 - 1/6/1990 - 1/6/1990 - 1/6/1990 - 1/6/1990 - 1/6/1990 - 1/6/1990 - 1/6/1990 - 1/6/1990 - 1/6/1990 - 1/6/1990 - 1/6/1990 - 1/6/1990 - 1/6/1990 - 1/6/1990 - 1/6/1990 - 1/6/1990 - 1/6/1990 - 1/6/1990 - 1/6/1990 - 1/6/1990 - 1/6/1990 - 1/6/1990 - 1/6/1990 - 1/6/1990 - 1/6/1990 - 1/6/1990 - 1/6/1990 - 1/6/1990 - 1/6/1990 - 1/6/1990 - 1/6/1990 - 1/6/1990 - 1/6/1990 - 1/6/1990 - 1/6/1990 - 1/6/1990 - 1/6/1990 - 1/6/1990 - 1/6/1990 - 1/6/1990 - 1/6/1990 - 1/6/1990 - 1/6/1990 - 1/6/1990 - 1/6/1990 |
| 16-13-202-002-0000 16-02-329-019-0000 16-02-329-019-0000 16-02-313-036-0000 17-18-102-051-0000 16-13-201-008-0000 16-13-103-011-0000 16-13-103-011-0000 16-13-103-011-0000 16-13-201-015-0000 16-13-201-015-0000 16-13-201-016-0000 16-13-103-046-0000 16-13-105-001-0000 16-13-105-001-0000 16-13-105-001-0000 16-13-229-007-0000 16-13-239-006-0000 16-11-113-019-0000 16-12-111-019-0000 16-12-111-019-0000 16-11-113-019-0000 16-11-113-019-0000 16-11-113-019-0000 16-11-113-019-0000 16-11-113-019-0000 16-11-114-101-0000 16-11-115-010000 16-11-115-010000 16-11-116-010000 16-11-116-010000 16-11-116-010000 16-11-116-010000 16-11-116-010000 16-11-116-010000 16-11-116-010000 16-11-116-010000 16-11-116-010000 | 2565 W MADISON ST 854 N RIDGEWAY AVE 3035 W LAKE ST 1024 N RIDGEWAY AVE 2120 W MONROE ST 2662 W MONROE ST 2921 W MADISON ST 2915 W MADISON ST 2915 W MADISON ST 2909 W MADISON ST 2624 W MONROE ST 2909 W MADISON ST 2622 W MONROE ST 2843 W LAKE ST 2957 W MADISON ST 2622 W MONROE ST 2843 W LAKE ST 2957 W MADISON ST 2855 W MADISON ST 24007 W LAKE ST 24 N CAMPBELL AVE 2645 W WILCOX ST 214 N ALBANY AVE 2739 W GLADYS AVE 2936 W MADISON ST 519 N TROY ST 627 N AVERS AVE 2551 W LAKE ST 2339 W WARREN BLVD 2608 W ADAMS ST 2527 W LAKE ST | Owned by City | C2-2 C1-2 RM-5 M1-2 RS-3 PD 575 RM-5 C1-2 C1-2 RM-5 C1-2 C1-2 C1-2 C1-2 C1-2 C1-2 C1-2 C1-2 | 27 NEAR WEST SIDE 27 NEAR WEST SIDE 27 NEAR WEST SIDE 27 HEAR WEST SIDE 27 HEAR WEST SIDE 27 HEAR WEST SIDE 27 HEAR WEST SIDE 27 EAST GARFIELD PARK 27 NEAR WEST SIDE 27 EAST GARFIELD PARK 28 EAST GARFIELD PARK 29 EAST GARFIELD PARK 20 EAST GARFIELD PARK 21 EAST GARFIELD PARK 22 EAST GARFIELD PARK 23 EAST GARFIELD PARK 24 EAST GARFIELD PARK 25 EAST GARFIELD PARK 26 EAST GARFIELD PARK 27 EAST GARFIELD PARK 27 EAST GARFIELD PARK 28 EAST GARFIELD PARK 29 EAST GARFIELD PARK 21 EAST GARFIELD PARK 21 HUMBOLDT PARK 27 HUMBOLDT PARK 27 NEAR WEST SIDE 27 NEAR WEST SIDE 27 EAST GARFIELD PARK 27 NEAR WEST SIDE 27 EAST GARFIELD PARK 28 NEAR WEST SIDE 27 EAST GARFIELD PARK 28 NEAR WEST SIDE 28 EAST GARFIELD PARK 29 NEAR WEST SIDE 21 EAST GARFIELD PARK 21 NEAR WEST SIDE 21 EAST GARFIELD PARK 21 NEAR WEST SIDE 22 EAST GARFIELD PARK 23 NEAR WEST SIDE 24 EAST GARFIELD PARK 25 NEAR WEST SIDE 26 EAST GARFIELD PARK 27 NEAR WEST SIDE 27 NEAR WEST SIDE | Partially Verified Verified Verified Unverified | 10/22/1998 - 1/6/1999 - 1/6/1999 - 1/6/1999 - 1/6/1990 - 1/6/1990 - 1/6/1990 - 1/6/1990 - 1/6/1990 - 1/6/1990 - 1/6/1990 - 1/6/1990 - 1/6/1990 - 1/6/1990 - 1/6/1990 - 1/6/1990 - 1/6/1990 - 1/6/1990 - 1/6/1990 - 1/6/1990 - 1/6/1990 - 1/6/1990 - 1/6/1990 - 1/6/1990 - 1/6/1990 - 1/6/1990 - 1/6/1990 - 1/6/1990 - 1/6/1990 - 1/6/1990 - 1/6/1990 - 1/6/1990 - 1/6/1990 - 1/6/1990 - 1/6/1990 - 1/6/1990 - 1/6/1990 - 1/6/1990 - 1/6/1990 - 1/6/1990 - 1/6/1990 - 1/6/1990 - 1/6/1990 - 1/6/1990 - 1/6/1990 - 1/6/1990 - 1/6/1990 - 1/6/1990 - 1/6/1990 - 1/6/1990 - 1/6/1990 - 1/6/1990 - 1/6/1990 - 1/6/1990 - 1/6/1990 - 1/6/1990 - 1/6/1990 - 1/6/1990 - 1/6/1990 - 1/6/1990 - 1/6/1990 - 1/6/1990 - 1/6/1990 - 1/6/1990 - 1/6/1990 - 1/6/1990 - 1/6/1990 - 1/6/1990 - 1/6/1990 - 1/6/1990 - 1/6/1990 - 1/6/1990 - 1/6/1990 - 1/6/1990 - 1/6/1990 - 1/6/1990 - 1/6/1990 - 1/6/1990 - 1/6/1990 - 1/6/1990 - 1/6/1990 - 1/6/1990 - 1/6/1990 - 1/6/1990 - 1/6/1990 - 1/6/1990 - 1/6/1990 - 1/6/1990 - 1/6/1990 - 1/6/1990 - 1/6/1990 - 1/6/1990 - 1/6/1990 - 1/6/1990 - 1/6/1990 - 1/6/1990 - 1/6/1990 - 1/6/1990 - 1/6/1990 - 1/6/1990 - 1/6/1990 - 1/6/1990 - 1/6/1990 - 1/6/1990 - 1/6/1990 - 1/6/1990 - 1/6/1990 - 1/6/1990 - 1/6/1990 - 1/6/1990 - 1/6/1990 - 1/6/1990 - 1/6/1990 - 1/6/1990 - 1/6/1990 - 1/6/1990 - 1/6/1990 - 1/6/1990 - 1/6/1990 - 1/6/1990 - 1/6/1990 - 1/6/1990 - 1/6/1990 - 1/6/1990 - 1/6/1990 - 1/6/1990 - 1/6/1990 - 1/6/1990 - 1/6/1990 - 1/6/1990 - 1/6/1990 - 1/6/1990 - 1/6/1990 - 1/6/1990 - 1/6/1990 - 1/6/1990 - 1/6/1990 - 1/6/1990 - 1/6/1990 - 1/6/1990 - 1/6/1990 - 1/6/1990 - 1/6/1990 - 1/6/1990 - 1/6/1990 - 1/6/1990 - 1/6/1990 - 1/6/1990 - 1/6/1990 - 1/6/1990 - 1/6/1990 - 1/6/1990 - 1/6/1990 - 1/6/1990 - 1/6/1990 - 1/6/1990 - 1/6/1990 - 1/6/1990 - 1/6/1990 - 1/6/1990 - 1/6/1990 - 1/6/1990 - 1/6/1990 - 1/6/1990 - 1/6/1990 - 1/6/1990 - 1/6/1990 - 1/6/1990 - 1/6/1990 - 1/6/1990 - 1/6/1990 - 1/6/1990 - 1/6/1990 - 1/6/1990 - 1/6/1990 - 1/6/1990 - 1/6/1990 - 1/6/1990 - 1/6/1990 - 1/6/1990 - 1/6/1990 - 1/6/1990 - 1/6/1990 - 1/6/1990 - 1/6/1990 - 1/6/1990 |
| 16-13-202-002-0000 16-02-329-019-0000 16-02-313-036-0000 17-18-102-051-0000 16-13-103-011-0000 16-13-103-011-0000 16-13-103-011-0000 16-13-103-012-0000 16-13-103-014-0000 16-13-201-015-0000 16-13-201-016-0000 16-13-105-001-0000 16-13-105-001-0000 16-13-105-001-0000 16-13-105-001-0000 16-13-209-007-0000 16-13-209-007-0000 16-12-330-034-0000 16-12-330-034-0000 16-11-113-019-0000 16-12-416-009-0000 16-12-416-009-0000 16-13-209-038-0000 16-13-209-038-0000 16-13-219-016-00000 16-11-113-019-0000 16-11-113-019-0000 16-11-113-019-0000 16-11-113-019-0000 16-11-113-019-0000 16-11-113-019-0000 16-11-113-019-0000 16-11-113-019-0000 16-11-113-019-0000 16-11-113-019-0000 16-11-113-019-0000 16-11-113-019-0000 16-11-113-019-0000 16-11-113-019-0000 16-11-113-019-0000 16-11-113-019-0000 | 2565 W MADISON ST 854 N RIDGEWAY AVE 3035 W LAKE ST 1024 N RIDGEWAY AVE 2120 W MONROE ST 2662 W MONROE ST 2951 W MADISON ST 2915 W MADISON ST 2915 W MADISON ST 2952 W MONROE ST 2999 W MADISON ST 2622 W MONROE ST 2999 W MADISON ST 2622 W MONROE ST 2843 W LAKE ST 2957 W MADISON ST 2007 W LAKE ST 24 N CAMPBELL AVE 2645 W WILCOX ST 214 N ALBANY AVE 2739 W GLADYS AVE 2936 W MADISON ST 191 N TROY ST 627 N AVERS AVE 2551 W LAKE ST 2339 W WARREN BLVD 2668 W ADAMS ST 2527 W LAKE ST 2524 W MAPYOLE AVE 560 N TRUMBULL AVE | Owned by City | C2-2 C1-2 RM-5 M1-2 RS-3 PD 575 RM-5 C1-2 RM-5 C1-2 RM-5 C1-2 C1-2 C1-2 C1-2 C1-2 C1-2 C1-2 C1-2 | 27 NEAR WEST SIDE 27 NEAR WEST SIDE 27 NEAR WEST SIDE 27 NEAR WEST SIDE 27 HUMBOLDT PARK 27 EAST GARFIELD PARK 27 NEAR WEST SIDE 28 HUMBOLDT PARK 27 NEAR WEST SIDE 28 EAST GARFIELD PARK 27 EAST GARFIELD PARK 27 EAST GARFIELD PARK 27 EAST GARFIELD PARK 27 EAST GARFIELD PARK 28 EAST GARFIELD PARK 29 EAST GARFIELD PARK 20 EAST GARFIELD PARK 21 EAST GARFIELD PARK 22 EAST GARFIELD PARK 23 EAST GARFIELD PARK 24 EAST GARFIELD PARK 25 EAST GARFIELD PARK 26 EAST GARFIELD PARK 27 EAST GARFIELD PARK 28 EAST GARFIELD PARK 29 EAST GARFIELD PARK 21 EAST GARFIELD PARK 21 EAST GARFIELD PARK 22 EAST GARFIELD PARK 23 EAST GARFIELD PARK 24 HUMBOLDT PARK 27 HUMBOLDT PARK 27 NEAR WEST SIDE | Partially Verified Verified Verified Unverified Unverif | 10/22/1998 - 1/6/1999 - 1/6/1999 - 1/6/1999 - 1/6/1990 - 1/6/1990 - 1/6/1990 - 1/6/1990 - 1/6/1990 - 1/6/1990 - 1/6/1990 - 1/6/1990 - 1/6/1990 - 1/6/1990 - 1/6/1990 - 1/6/1990 - 1/6/1990 - 1/6/1990 - 1/6/1990 - 1/6/1990 - 1/6/1990 - 1/6/1990 - 1/6/1990 - 1/6/1990 - 1/6/1990 - 1/6/1990 - 1/6/1990 - 1/6/1990 - 1/6/1990 - 1/6/1990 - 1/6/1990 - 1/6/1990 - 1/6/1990 - 1/6/1990 - 1/6/1990 - 1/6/1990 - 1/6/1990 - 1/6/1990 - 1/6/1990 - 1/6/1990 - 1/6/1990 - 1/6/1990 - 1/6/1990 - 1/6/1990 - 1/6/1990 - 1/6/1990 - 1/6/1990 - 1/6/1990 - 1/6/1990 - 1/6/1990 - 1/6/1990 - 1/6/1990 - 1/6/1990 - 1/6/1990 - 1/6/1990 - 1/6/1990 - 1/6/1990 - 1/6/1990 - 1/6/1990 - 1/6/1990 - 1/6/1990 - 1/6/1990 - 1/6/1990 - 1/6/1990 - 1/6/1990 - 1/6/1990 - 1/6/1990 - 1/6/1990 - 1/6/1990 - 1/6/1990 - 1/6/1990 - 1/6/1990 - 1/6/1990 - 1/6/1990 - 1/6/1990 - 1/6/1990 - 1/6/1990 - 1/6/1990 - 1/6/1990 - 1/6/1990 - 1/6/1990 - 1/6/1990 - 1/6/1990 - 1/6/1990 - 1/6/1990 - 1/6/1990 - 1/6/1990 - 1/6/1990 - 1/6/1990 - 1/6/1990 - 1/6/1990 - 1/6/1990 - 1/6/1990 - 1/6/1990 - 1/6/1990 - 1/6/1990 - 1/6/1990 - 1/6/1990 - 1/6/1990 - 1/6/1990 - 1/6/1990 - 1/6/1990 - 1/6/1990 - 1/6/1990 - 1/6/1990 - 1/6/1990 - 1/6/1990 - 1/6/1990 - 1/6/1990 - 1/6/1990 - 1/6/1990 - 1/6/1990 - 1/6/1990 - 1/6/1990 - 1/6/1990 - 1/6/1990 - 1/6/1990 - 1/6/1990 - 1/6/1990 - 1/6/1990 - 1/6/1990 - 1/6/1990 - 1/6/1990 - 1/6/1990 - 1/6/1990 - 1/6/1990 - 1/6/1990 - 1/6/1990 - 1/6/1990 - 1/6/1990 - 1/6/1990 - 1/6/1990 - 1/6/1990 - 1/6/1990 - 1/6/1990 - 1/6/1990 - 1/6/1990 - 1/6/1990 - 1/6/1990 - 1/6/1990 - 1/6/1990 - 1/6/1990 - 1/6/1990 - 1/6/1990 - 1/6/1990 - 1/6/1990 - 1/6/1990 - 1/6/1990 - 1/6/1990 - 1/6/1990 - 1/6/1990 - 1/6/1990 - 1/6/1990 - 1/6/1990 - 1/6/1990 - 1/6/1990 - 1/6/1990 - 1/6/1990 - 1/6/1990 - 1/6/1990 - 1/6/1990 - 1/6/1990 - 1/6/1990 - 1/6/1990 - 1/6/1990 - 1/6/1990 - 1/6/1990 - 1/6/1990 - 1/6/1990 - 1/6/1990 - 1/6/1990 - 1/6/1990 - 1/6/1990 - 1/6/1990 - 1/6/1990 - 1/6/1990 - 1/6/1990 - 1/6/1990 - 1/6/1990 - 1/6/1990 - 1/6/1990 - 1/6/1990 - 1/6/1990 - 1/6/1990 - 1/6/1990 - 1/6/1990 |
| 16-13-202-002-0000 16-02-329-019-0000 16-02-329-019-0000 16-12-320-006-0000 17-18-102-051-0000 16-13-103-010-0000 16-13-103-011-0000 16-13-103-012-0000 16-13-103-011-0000 16-13-103-011-0000 16-13-103-010-0000 16-13-103-010-0000 16-13-103-010-0000 16-13-103-010-0000 16-13-103-010-0000 16-13-103-010-0000 16-13-103-010-0000 16-13-103-010-0000 16-11-113-010-0000 16-11-113-010-0000 16-11-113-010-0000 16-11-113-010-0000 16-11-113-010-0000 16-11-113-010-0000 16-11-113-010-0000 16-11-113-010-0000 16-11-113-010-0000 16-11-113-010-0000 16-11-113-010-0000 16-11-113-010-0000 16-11-113-010-0000 16-11-113-010-0000 16-11-113-010-0000 16-11-113-010-0000 16-11-113-010-0000 16-11-113-010-0000 16-11-113-010-0000 16-11-114-010-0000 16-11-110-0000 16-11-110-0000 16-11-110-00000 16-11-110-00000 16-11-110-00000 16-11-110-00000 | 2565 W MADISON ST 854 N RIDGEWAY AVE 3035 W LAKE ST 1024 N RIDGEWAY AVE 2120 W MONROE ST 2662 W MONROE ST 2921 W MADISON ST 2921 W MADISON ST 2624 W MONROE ST 2624 W MONROE ST 2624 W MONROE ST 2905 W MADISON ST 2622 W MONROE ST 2952 W MADISON ST 2622 W MONROE ST 2007 W LAKE ST 2007 W LAKE ST 24 N CAMPBELL AVE 24 N CAMPBELL AVE 24 N CAMPBELL AVE 24 N CAMPSELL ST 214 N ALBANY AVE 2739 W GLADYS AVE 2936 W MADISON ST 519 N TROY ST 627 N AVERS AVE 2551 W LAKE ST 2339 W WARREN BLVD 2608 W ADAMS ST 2527 W LAKE ST 2528 W MAYPOLE AVE 600 N TRUMBULL AVE | Owned by City | C2-2 C1-2 RM-5 M1-2 RS-3 PD 575 RM-5 C1-2 RM-5 C1-2 RM-5 C1-2 C1-2 C1-2 C1-2 C1-2 M1-1 M1-2 RT-4 RT-4 RT-4 RT-4 PD 843 PMD 4 RS-3 RS-3 RS-3 RS-3 RS-3 RS-3 RS-3 RS-3 | 27 NEAR WEST SIDE 27 NEAR WEST SIDE 27 NEAR WEST SIDE 27 NEAR WEST SIDE 27 HUMBOLDT PARK 27 EAST GARRIELD PARK 27 EAST GARRIELD PARK 27 NEAR WEST SIDE 27 EAST GARRIELD PARK 27 EAST GARRIELD PARK 28 EAST GARRIELD PARK 29 EAST GARRIELD PARK 20 EAST GARRIELD PARK 21 EAST GARRIELD PARK 22 EAST GARRIELD PARK 23 EAST GARRIELD PARK 24 EAST GARRIELD PARK 25 EAST GARRIELD PARK 26 EAST GARRIELD PARK 27 EAST GARRIELD PARK 28 EAST GARRIELD PARK 29 EAST GARRIELD PARK 21 EAST GARRIELD PARK 22 EAST GARRIELD PARK 23 EAST GARRIELD PARK 24 EAST GARRIELD PARK 25 EAST GARRIELD PARK 26 EAST GARRIELD PARK 27 EAST GARRIELD PARK 28 EAST GARRIELD PARK 29 EAST GARRIELD PARK 21 EAST GARRIELD PARK 22 EAST GARRIELD PARK 23 HUMBOLDT PARK 24 HUMBOLDT PARK 25 NEAR WEST SIDE 26 NEAR WEST SIDE 27 NEAR WEST SIDE | Partially Verified Verified Verified Unverified | 10/22/1998 - 1/6/1999 - 1/6/1999 - 1/6/1999 - 1/6/1990 - 1/6/1990 - 1/6/1990 - 1/6/1990 - 1/6/1990 - 1/6/1990 - 1/6/1990 - 1/6/1990 - 1/6/1990 - 1/6/1990 - 1/6/1990 - 1/6/1990 - 1/6/1990 - 1/6/1990 - 1/6/1990 - 1/6/1990 - 1/6/1990 - 1/6/1990 - 1/6/1990 - 1/6/1990 - 1/6/1990 - 1/6/1990 - 1/6/1990 - 1/6/1990 - 1/6/1990 - 1/6/1990 - 1/6/1990 - 1/6/1990 - 1/6/1990 - 1/6/1990 - 1/6/1990 - 1/6/1990 - 1/6/1990 - 1/6/1990 - 1/6/1990 - 1/6/1990 - 1/6/1990 - 1/6/1990 - 1/6/1990 - 1/6/1990 - 1/6/1990 - 1/6/1990 - 1/6/1990 - 1/6/1990 - 1/6/1990 - 1/6/1990 - 1/6/1990 - 1/6/1990 - 1/6/1990 - 1/6/1990 - 1/6/1990 - 1/6/1990 - 1/6/1990 - 1/6/1990 - 1/6/1990 - 1/6/1990 - 1/6/1990 - 1/6/1990 - 1/6/1990 - 1/6/1990 - 1/6/1990 - 1/6/1990 - 1/6/1990 - 1/6/1990 - 1/6/1990 - 1/6/1990 - 1/6/1990 - 1/6/1990 - 1/6/1990 - 1/6/1990 - 1/6/1990 - 1/6/1990 - 1/6/1990 - 1/6/1990 - 1/6/1990 - 1/6/1990 - 1/6/1990 - 1/6/1990 - 1/6/1990 - 1/6/1990 - 1/6/1990 - 1/6/1990 - 1/6/1990 - 1/6/1990 - 1/6/1990 - 1/6/1990 - 1/6/1990 - 1/6/1990 - 1/6/1990 - 1/6/1990 - 1/6/1990 - 1/6/1990 - 1/6/1990 - 1/6/1990 - 1/6/1990 - 1/6/1990 - 1/6/1990 - 1/6/1990 - 1/6/1990 - 1/6/1990 - 1/6/1990 - 1/6/1990 - 1/6/1990 - 1/6/1990 - 1/6/1990 - 1/6/1990 - 1/6/1990 - 1/6/1990 - 1/6/1990 - 1/6/1990 - 1/6/1990 - 1/6/1990 - 1/6/1990 - 1/6/1990 - 1/6/1990 - 1/6/1990 - 1/6/1990 - 1/6/1990 - 1/6/1990 - 1/6/1990 - 1/6/1990 - 1/6/1990 - 1/6/1990 - 1/6/1990 - 1/6/1990 - 1/6/1990 - 1/6/1990 - 1/6/1990 - 1/6/1990 - 1/6/1990 - 1/6/1990 - 1/6/1990 - 1/6/1990 - 1/6/1990 - 1/6/1990 - 1/6/1990 - 1/6/1990 - 1/6/1990 - 1/6/1990 - 1/6/1990 - 1/6/1990 - 1/6/1990 - 1/6/1990 - 1/6/1990 - 1/6/1990 - 1/6/1990 - 1/6/1990 - 1/6/1990 - 1/6/1990 - 1/6/1990 - 1/6/1990 - 1/6/1990 - 1/6/1990 - 1/6/1990 - 1/6/1990 - 1/6/1990 - 1/6/1990 - 1/6/1990 - 1/6/1990 - 1/6/1990 - 1/6/1990 - 1/6/1990 - 1/6/1990 - 1/6/1990 - 1/6/1990 - 1/6/1990 - 1/6/1990 - 1/6/1990 - 1/6/1990 - 1/6/1990 - 1/6/1990 - 1/6/1990 - 1/6/1990 - 1/6/1990 - 1/6/1990 - 1/6/1990 - 1/6/1990 - 1/6/1990 - 1/6/1990 - 1/6/1990 - 1/6/1990 - 1/6/1990 |
| 16-13-202-002-0000 16-02-329-019-0000 16-12-320-006-0000 16-12-313-036-0000 17-18-102-051-0000 16-13-103-011-0000 16-13-103-011-0000 16-13-103-011-0000 16-13-103-011-0000 16-13-201-015-0000 16-13-201-015-0000 16-13-201-016-0000 16-13-103-0000 16-13-105-001-0000 16-13-105-001-0000 16-13-105-001-0000 16-13-105-001-0000 16-13-105-001-0000 16-13-105-001-0000 16-13-105-001-0000 16-13-105-001-0000 16-13-105-001-0000 16-13-105-001-0000 16-13-209-007-0000 16-13-209-007-0000 16-13-209-0000 16-13-209-0000 16-12-16-009-0000 16-12-16-009-0000 16-12-16-16-009-0000 16-12-16-16-000000 16-12-16-16-000000 16-12-16-16-000000 16-11-21-16-000000 16-11-21-16-0000000000000000000000000000 | 2565 W MADISON ST 854 N RIDGEWAY AVE 3035 W LAKE ST 1024 N RIDGEWAY AVE 2120 W MONROE ST 2662 W MONROE ST 2921 W MADISON ST 2915 W MADISON ST 2915 W MADISON ST 2909 W MADISON ST 2624 W MONROE ST 2909 W MADISON ST 2622 W MONROE ST 2843 W LAKE ST 2957 W MADISON ST 2622 W MONROE ST 2843 W LAKE ST 2957 W MADISON ST 2007 W LAKE ST 24 N CAMPBELL AVE 2645 W WILCOX ST 214 N ALBANY AVE 2739 W GLADYS AVE 2739 W GLADYS AVE 2739 W GLADYS AVE 2739 W GLADYS ST 519 N TROY ST 627 N AVERS AVE 2551 W LAKE ST 2339 W WARREN BLVD 2608 W ADAMS ST 2527 W LAKE ST 2527 W LAKE ST 2528 W MAYPOLE AVE 600 N TRUMBULL AVE 2530 W MAYPOLE AVE 1700 W MADISON ST | Owned by City | C2-2 C1-2 RM-5 M1-2 RS-3 PD 575 RM-5 C1-2 C1-2 RM-5 C1-2 C1-2 C1-2 C1-2 C1-2 M1-1 RT-4 RT-4 C1-2 RS-3 RS-3 RS-3 RS-3 PMD 4 RT-4 PD 843 PMD 4 RS-3 | 27 NEAR WEST SIDE 27 NEAR WEST SIDE 27 NEAR WEST SIDE 27 HEAR WEST SIDE 27 HEAR WEST SIDE 27 HUMBOLDT PARK 27 EAST GARFIELD PARK 27 NEAR WEST SIDE 27 EAST GARFIELD PARK 27 EAST GARFIELD PARK 27 EAST GARFIELD PARK 27 EAST GARFIELD PARK 28 EAST GARFIELD PARK 29 EAST GARFIELD PARK 20 EAST GARFIELD PARK 21 EAST GARFIELD PARK 22 EAST GARFIELD PARK 23 EAST GARFIELD PARK 24 EAST GARFIELD PARK 25 EAST GARFIELD PARK 26 EAST GARFIELD PARK 27 EAST GARFIELD PARK 28 EAST GARFIELD PARK 29 EAST GARFIELD PARK 21 EAST GARFIELD PARK 21 EAST GARFIELD PARK 22 EAST GARFIELD PARK 23 EAST GARFIELD PARK 24 HUMBOLDT PARK 25 HUMBOLDT PARK 26 NEAR WEST SIDE 27 EAST GARFIELD PARK 27 NEAR WEST SIDE 27 EAST GARFIELD PARK 28 NEAR WEST SIDE 29 EAST GARFIELD PARK 21 NEAR WEST SIDE 27 NEAR WEST SIDE | Partially Verified Verified Verified Unverified | 10/22/1998 - 1/6/1999 - 1/6/1999 - 1/6/1999 - 1/6/1990 - 1/6/1990 - 1/6/1990 - 1/6/1990 - 1/6/1990 - 1/6/1990 - 1/6/1990 - 1/6/1990 - 1/6/1990 - 1/6/1990 - 1/6/1990 - 1/6/1990 - 1/6/1990 - 1/6/1990 - 1/6/1990 - 1/6/1990 - 1/6/1990 - 1/6/1990 - 1/6/1990 - 1/6/1990 - 1/6/1990 - 1/6/1990 - 1/6/1990 - 1/6/1990 - 1/6/1990 - 1/6/1990 - 1/6/1990 - 1/6/1990 - 1/6/1990 - 1/6/1990 - 1/6/1990 - 1/6/1990 - 1/6/1990 - 1/6/1990 - 1/6/1990 - 1/6/1990 - 1/6/1990 - 1/6/1990 - 1/6/1990 - 1/6/1990 - 1/6/1990 - 1/6/1990 - 1/6/1990 - 1/6/1990 - 1/6/1990 - 1/6/1990 - 1/6/1990 - 1/6/1990 - 1/6/1990 - 1/6/1990 - 1/6/1990 - 1/6/1990 - 1/6/1990 - 1/6/1990 - 1/6/1990 - 1/6/1990 - 1/6/1990 - 1/6/1990 - 1/6/1990 - 1/6/1990 - 1/6/1990 - 1/6/1990 - 1/6/1990 - 1/6/1990 - 1/6/1990 - 1/6/1990 - 1/6/1990 - 1/6/1990 - 1/6/1990 - 1/6/1990 - 1/6/1990 - 1/6/1990 - 1/6/1990 - 1/6/1990 - 1/6/1990 - 1/6/1990 - 1/6/1990 - 1/6/1990 - 1/6/1990 - 1/6/1990 - 1/6/1990 - 1/6/1990 - 1/6/1990 - 1/6/1990 - 1/6/1990 - 1/6/1990 - 1/6/1990 - 1/6/1990 - 1/6/1990 - 1/6/1990 - 1/6/1990 - 1/6/1990 - 1/6/1990 - 1/6/1990 - 1/6/1990 - 1/6/1990 - 1/6/1990 - 1/6/1990 - 1/6/1990 - 1/6/1990 - 1/6/1990 - 1/6/1990 - 1/6/1990 - 1/6/1990 - 1/6/1990 - 1/6/1990 - 1/6/1990 - 1/6/1990 - 1/6/1990 - 1/6/1990 - 1/6/1990 - 1/6/1990 - 1/6/1990 - 1/6/1990 - 1/6/1990 - 1/6/1990 - 1/6/1990 - 1/6/1990 - 1/6/1990 - 1/6/1990 - 1/6/1990 - 1/6/1990 - 1/6/1990 - 1/6/1990 - 1/6/1990 - 1/6/1990 - 1/6/1990 - 1/6/1990 - 1/6/1990 - 1/6/1990 - 1/6/1990 - 1/6/1990 - 1/6/1990 - 1/6/1990 - 1/6/1990 - 1/6/1990 - 1/6/1990 - 1/6/1990 - 1/6/1990 - 1/6/1990 - 1/6/1990 - 1/6/1990 - 1/6/1990 - 1/6/1990 - 1/6/1990 - 1/6/1990 - 1/6/1990 - 1/6/1990 - 1/6/1990 - 1/6/1990 - 1/6/1990 - 1/6/1990 - 1/6/1990 - 1/6/1990 - 1/6/1990 - 1/6/1990 - 1/6/1990 - 1/6/1990 - 1/6/1990 - 1/6/1990 - 1/6/1990 - 1/6/1990 - 1/6/1990 - 1/6/1990 - 1/6/1990 - 1/6/1990 - 1/6/1990 - 1/6/1990 - 1/6/1990 - 1/6/1990 - 1/6/1990 - 1/6/1990 - 1/6/1990 - 1/6/1990 - 1/6/1990 - 1/6/1990 - 1/6/1990 - 1/6/1990 - 1/6/1990 - 1/6/1990 - 1/6/1990 - 1/6/1990 |
| 16-13-202-002-0000 16-02-329-019-0000 16-02-329-019-0000 16-02-313-036-0000 17-18-102-051-0000 16-13-103-011-0000 16-13-103-011-0000 16-13-103-012-0000 16-13-103-012-0000 16-13-103-014-0000 16-13-201-016-0000 16-13-201-016-0000 16-13-105-001-0000 16-13-105-001-0000 16-13-105-001-0000 16-13-105-001-0000 16-12-320-00000 16-12-320-00000 16-12-320-00000 16-13-230-00000 16-12-330-034-0000 16-12-3416-009-0000 16-12-416-009-0000 16-12-416-009-0000 16-12-416-015-0000 16-12-416-015-0000 16-12-416-034-0000 16-12-416-034-0000 16-12-416-034-0000 16-12-416-040-0000 16-12-416-040-0000 16-12-416-040-0000 16-17-07-434-021-0000 17-07-434-021-0000 17-07-343-026-0000 | 2565 W MADISON ST 854 N RIDGEWAY AVE 3035 W LAKE ST 1024 N RIDGEWAY AVE 2120 W MONROE ST 2662 W MONROE ST 2951 W MADISON ST 2915 W MADISON ST 2915 W MADISON ST 2952 W MONROE ST 2999 W MADISON ST 2622 W MONROE ST 2999 W MADISON ST 2622 W MONROE ST 2843 W LAKE ST 2957 W MADISON ST 2007 W LAKE ST 24 N CAMPBELL AVE 2645 W WILCOX ST 214 N ALBANY AVE 2739 W GLADYS AVE 2739 W GLADYS AVE 2936 W MADISON ST 519 N TROY ST 627 N AVERS AVE 2551 W LAKE ST 2339 W WARREN BLVD 2608 W ADAMS ST 2527 W LAKE ST 2528 W MAPPOLE AVE 600 N TRUMBULL AVE 2530 W MAPPOLE AVE 600 N TRUMBULL AVE 2530 W MAPPOLE AVE 1700 W MADISON ST 1658 W MADISON ST | Owned by City | C2-2 C1-2 RM-5 M1-2 RS-3 PD 575 RM-5 C1-2 RM-5 C1-2 RM-5 C1-2 C1-2 C1-2 C1-2 C1-2 C1-2 RT-4 RT-4 C1-2 RS-3 PMD 4 RT-4 RS-3 PMD 4 RS-3 PMD 4 RS-3 PMD 5 RS-3 PMD 6 RS-3 PMD 6 RS-3 PMD 6 RS-3 PMD 7 RS-3 PMD 6 RS-3 PMD 7 RS-3 PMD 6 RS-3 PMD 7 RS-3 PMD 1 RS-3 RS-3 RS-3 RS-3 RS-3 RS-3 RS-3 RS-3 | 27 NEAR WEST SIDE 27 NEAR WEST SIDE 27 NEAR WEST SIDE 27 NEAR WEST SIDE 27 HUMBOLDT PARK 27 EAST GARFIELD PARK 27 HUMBOLDT PARK 27 NEAR WEST SIDE 28 EAST GARFIELD PARK 27 EAST GARFIELD PARK 28 EAST GARFIELD PARK 29 EAST GARFIELD PARK 20 EAST GARFIELD PARK 21 EAST GARFIELD PARK 22 EAST GARFIELD PARK 23 EAST GARFIELD PARK 24 EAST GARFIELD PARK 25 EAST GARFIELD PARK 26 EAST GARFIELD PARK 27 EAST GARFIELD PARK 27 EAST GARFIELD PARK 28 HUMBOLDT PARK 29 HUMBOLDT PARK 21 HUMBOLDT PARK 21 HUMBOLDT PARK 27 NEAR WEST SIDE | Partially Verified Verified Verified Unverified Unverif | 10/22/1998 - 1/6/1999 - 1/6/1999 - 1/6/1999 - 1/6/1990 - 1/6/1990 - 1/6/1990 - 1/6/1990 - 1/6/1990 - 1/6/1990 - 1/6/1990 - 1/6/1990 - 1/6/1990 - 1/6/1990 - 1/6/1990 - 1/6/1990 - 1/6/1990 - 1/6/1990 - 1/6/1990 - 1/6/1990 - 1/6/1990 - 1/6/1990 - 1/6/1990 - 1/6/1990 - 1/6/1990 - 1/6/1990 - 1/6/1990 - 1/6/1990 - 1/6/1990 - 1/6/1990 - 1/6/1990 - 1/6/1990 - 1/6/1990 - 1/6/1990 - 1/6/1990 - 1/6/1990 - 1/6/1990 - 1/6/1990 - 1/6/1990 - 1/6/1990 - 1/6/1990 - 1/6/1990 - 1/6/1990 - 1/6/1990 - 1/6/1990 - 1/6/1990 - 1/6/1990 - 1/6/1990 - 1/6/1990 - 1/6/1990 - 1/6/1990 - 1/6/1990 - 1/6/1990 - 1/6/1990 - 1/6/1990 - 1/6/1990 - 1/6/1990 - 1/6/1990 - 1/6/1990 - 1/6/1990 - 1/6/1990 - 1/6/1990 - 1/6/1990 - 1/6/1990 - 1/6/1990 - 1/6/1990 - 1/6/1990 - 1/6/1990 - 1/6/1990 - 1/6/1990 - 1/6/1990 - 1/6/1990 - 1/6/1990 - 1/6/1990 - 1/6/1990 - 1/6/1990 - 1/6/1990 - 1/6/1990 - 1/6/1990 - 1/6/1990 - 1/6/1990 - 1/6/1990 - 1/6/1990 - 1/6/1990 - 1/6/1990 - 1/6/1990 - 1/6/1990 - 1/6/1990 - 1/6/1990 - 1/6/1990 - 1/6/1990 - 1/6/1990 - 1/6/1990 - 1/6/1990 - 1/6/1990 - 1/6/1990 - 1/6/1990 - 1/6/1990 - 1/6/1990 - 1/6/1990 - 1/6/1990 - 1/6/1990 - 1/6/1990 - 1/6/1990 - 1/6/1990 - 1/6/1990 - 1/6/1990 - 1/6/1990 - 1/6/1990 - 1/6/1990 - 1/6/1990 - 1/6/1990 - 1/6/1990 - 1/6/1990 - 1/6/1990 - 1/6/1990 - 1/6/1990 - 1/6/1990 - 1/6/1990 - 1/6/1990 - 1/6/1990 - 1/6/1990 - 1/6/1990 - 1/6/1990 - 1/6/1990 - 1/6/1990 - 1/6/1990 - 1/6/1990 - 1/6/1990 - 1/6/1990 - 1/6/1990 - 1/6/1990 - 1/6/1990 - 1/6/1990 - 1/6/1990 - 1/6/1990 - 1/6/1990 - 1/6/1990 - 1/6/1990 - 1/6/1990 - 1/6/1990 - 1/6/1990 - 1/6/1990 - 1/6/1990 - 1/6/1990 - 1/6/1990 - 1/6/1990 - 1/6/1990 - 1/6/1990 - 1/6/1990 - 1/6/1990 - 1/6/1990 - 1/6/1990 - 1/6/1990 - 1/6/1990 - 1/6/1990 - 1/6/1990 - 1/6/1990 - 1/6/1990 - 1/6/1990 - 1/6/1990 - 1/6/1990 - 1/6/1990 - 1/6/1990 - 1/6/1990 - 1/6/1990 - 1/6/1990 - 1/6/1990 - 1/6/1990 - 1/6/1990 - 1/6/1990 - 1/6/1990 - 1/6/1990 - 1/6/1990 - 1/6/1990 - 1/6/1990 - 1/6/1990 - 1/6/1990 - 1/6/1990 - 1/6/1990 - 1/6/1990 - 1/6/1990 - 1/6/1990 - 1/6/1990 - 1/6/1990 - 1/6/1990 |
| 16-13-202-002-0000 16-02-329-019-0000 16-02-329-019-0000 16-12-320-006-0000 17-18-102-051-0000 16-13-103-010-0000 16-13-103-011-0000 16-13-103-011-0000 16-13-103-011-0000 16-13-103-011-0000 16-13-201-015-0000 16-13-201-016-0000 16-13-203-00000 16-13-103-010-0000 16-13-103-010-0000 16-13-103-010-0000 16-13-103-010-0000 16-13-103-010-0000 16-13-103-00000 16-13-103-00000 16-12-107-012-0000 16-11-113-019-0000 16-11-113-019-0000 16-11-113-019-0000 16-11-113-019-0000 16-11-113-019-0000 16-11-113-019-0000 16-11-113-019-0000 16-11-113-019-0000 16-11-113-019-0000 16-11-113-019-0000 16-11-113-019-0000 16-11-113-019-0000 16-11-113-019-0000 16-11-113-019-0000 16-11-113-019-0000 16-11-113-019-0000 16-11-113-019-0000 16-11-113-019-0000 16-11-113-019-0000 16-11-113-019-0000 16-11-113-019-0000 16-11-113-019-0000 16-11-113-019-0000 16-11-113-019-0000 16-11-113-019-0000 | 2565 W MADISON ST 854 N RIDGEWAY AVE 3035 W LAKE ST 1024 N RIDGEWAY AVE 2120 W MONROE ST 2662 W MONROE ST 2921 W MADISON ST 2915 W MADISON ST 2915 W MADISON ST 2915 W MADISON ST 2624 W MONROE ST 2909 W MADISON ST 2624 W MONROE ST 2843 W LAKE ST 2957 W MADISON ST 2007 W LAKE ST 24 N CAMPBELL AVE 24 N CAMPBELL AVE 24 N CAMPBELL AVE 24 N CAMPSELL ST 214 N ALBANY AVE 2739 W GLADYS AVE 2739 W GLADYS AVE 2739 W GLADYS AVE 2739 W GLADYS AVE 2739 W WAREN ST 519 N TROY ST 627 N AVERS AVE 2551 W LAKE ST 2339 W WARREN BLVD 2608 W ADAMS ST 2527 W LAKE ST 2548 W MAYPOLE AVE 600 N TRUMBULL AVE 2530 W MAYPOLE AVE 1700 W MADISON ST 1658 W MADISON ST 1158 N FEDZIE AVE | Owned by City | C2-2 C1-2 RM-5 M1-2 RS-3 PD 575 RM-5 C1-2 C1-2 RM-5 M1-2 C1-2 C1-2 C1-2 M1-1 M1-2 RT-4 RT-4 RT-4 RT-4 PD 843 PMD 4 RT-4 PD 843 PMD 4 RS-3 PMD 4 RS-3 PMD 4 RS-3 RS-3 RS-3 RS-3 RS-3 RS-3 RS-3 RS-3 | 27 NEAR WEST SIDE 27 HUMBOLDT PARK 27 EAST GARFIELD PARK 27 NEAR WEST SIDE 27 EAST GARFIELD PARK 27 EAST GARFIELD PARK 27 EAST GARFIELD PARK 28 EAST GARFIELD PARK 29 EAST GARFIELD PARK 20 EAST GARFIELD PARK 21 EAST GARFIELD PARK 22 EAST GARFIELD PARK 23 EAST GARFIELD PARK 24 EAST GARFIELD PARK 25 EAST GARFIELD PARK 26 EAST GARFIELD PARK 27 EAST GARFIELD PARK 28 EAST GARFIELD PARK 29 EAST GARFIELD PARK 21 EAST GARFIELD PARK 22 EAST GARFIELD PARK 23 EAST GARFIELD PARK 24 EAST GARFIELD PARK 25 EAST GARFIELD PARK 26 EAST GARFIELD PARK 27 EAST GARFIELD PARK 28 EAST GARFIELD PARK 29 EAST GARFIELD PARK 21 HUMBOLDT PARK 27 NEAR WEST SIDE | Partially Verified Verified Verified Unverified | 10/22/1998 - 1/6/1999 - 1/6/1999 - 1/6/1999 - 1/6/1990 - 1/6/1990 - 1/6/1990 - 1/6/1990 - 1/6/1990 - 1/6/1990 - 1/6/1990 - 1/6/1990 - 1/6/1990 - 1/6/1990 - 1/6/1990 - 1/6/1990 - 1/6/1990 - 1/6/1990 - 1/6/1990 - 1/6/1990 - 1/6/1990 - 1/6/1990 - 1/6/1990 - 1/6/1990 - 1/6/1990 - 1/6/1990 - 1/6/1990 - 1/6/1990 - 1/6/1990 - 1/6/1990 - 1/6/1990 - 1/6/1990 - 1/6/1990 - 1/6/1990 - 1/6/1990 - 1/6/1990 - 1/6/1990 - 1/6/1990 - 1/6/1990 - 1/6/1990 - 1/6/1990 - 1/6/1990 - 1/6/1990 - 1/6/1990 - 1/6/1990 - 1/6/1990 - 1/6/1990 - 1/6/1990 - 1/6/1990 - 1/6/1990 - 1/6/1990 - 1/6/1990 - 1/6/1990 - 1/6/1990 - 1/6/1990 - 1/6/1990 - 1/6/1990 - 1/6/1990 - 1/6/1990 - 1/6/1990 - 1/6/1990 - 1/6/1990 - 1/6/1990 - 1/6/1990 - 1/6/1990 - 1/6/1990 - 1/6/1990 - 1/6/1990 - 1/6/1990 - 1/6/1990 - 1/6/1990 - 1/6/1990 - 1/6/1990 - 1/6/1990 - 1/6/1990 - 1/6/1990 - 1/6/1990 - 1/6/1990 - 1/6/1990 - 1/6/1990 - 1/6/1990 - 1/6/1990 - 1/6/1990 - 1/6/1990 - 1/6/1990 - 1/6/1990 - 1/6/1990 - 1/6/1990 - 1/6/1990 - 1/6/1990 - 1/6/1990 - 1/6/1990 - 1/6/1990 - 1/6/1990 - 1/6/1990 - 1/6/1990 - 1/6/1990 - 1/6/1990 - 1/6/1990 - 1/6/1990 - 1/6/1990 - 1/6/1990 - 1/6/1990 - 1/6/1990 - 1/6/1990 - 1/6/1990 - 1/6/1990 - 1/6/1990 - 1/6/1990 - 1/6/1990 - 1/6/1990 - 1/6/1990 - 1/6/1990 - 1/6/1990 - 1/6/1990 - 1/6/1990 - 1/6/1990 - 1/6/1990 - 1/6/1990 - 1/6/1990 - 1/6/1990 - 1/6/1990 - 1/6/1990 - 1/6/1990 - 1/6/1990 - 1/6/1990 - 1/6/1990 - 1/6/1990 - 1/6/1990 - 1/6/1990 - 1/6/1990 - 1/6/1990 - 1/6/1990 - 1/6/1990 - 1/6/1990 - 1/6/1990 - 1/6/1990 - 1/6/1990 - 1/6/1990 - 1/6/1990 - 1/6/1990 - 1/6/1990 - 1/6/1990 - 1/6/1990 - 1/6/1990 - 1/6/1990 - 1/6/1990 - 1/6/1990 - 1/6/1990 - 1/6/1990 - 1/6/1990 - 1/6/1990 - 1/6/1990 - 1/6/1990 - 1/6/1990 - 1/6/1990 - 1/6/1990 - 1/6/1990 - 1/6/1990 - 1/6/1990 - 1/6/1990 - 1/6/1990 - 1/6/1990 - 1/6/1990 - 1/6/1990 - 1/6/1990 - 1/6/1990 - 1/6/1990 - 1/6/1990 - 1/6/1990 - 1/6/1990 - 1/6/1990 - 1/6/1990 - 1/6/1990 - 1/6/1990 - 1/6/1990 - 1/6/1990 - 1/6/1990 - 1/6/1990 - 1/6/1990 - 1/6/1990 - 1/6/1990 - 1/6/1990 - 1/6/1990 - 1/6/1990 - 1/6/1990 |
| 16-13-202-002-0000 16-02-329-019-0000 16-02-329-019-0000 16-02-313-036-0000 17-18-102-051-0000 16-13-103-011-0000 16-13-103-011-0000 16-13-103-012-0000 16-13-103-012-0000 16-13-103-014-0000 16-13-201-016-0000 16-13-201-016-0000 16-13-105-001-0000 16-13-105-001-0000 16-13-105-001-0000 16-13-105-001-0000 16-12-320-00000 16-12-320-00000 16-12-320-00000 16-13-230-00000 16-12-330-034-0000 16-12-3416-009-0000 16-12-416-009-0000 16-12-416-009-0000 16-12-416-015-0000 16-12-416-015-0000 16-12-416-034-0000 16-12-416-034-0000 16-12-416-034-0000 16-12-416-040-0000 16-12-416-040-0000 16-12-416-040-0000 16-17-07-434-021-0000 17-07-434-021-0000 17-07-343-026-0000 | 2565 W MADISON ST 854 N RIDGEWAY AVE 3035 W LAKE ST 1024 N RIDGEWAY AVE 2120 W MONROE ST 2662 W MONROE ST 2951 W MADISON ST 2915 W MADISON ST 2915 W MADISON ST 2952 W MONROE ST 2999 W MADISON ST 2622 W MONROE ST 2999 W MADISON ST 2622 W MONROE ST 2843 W LAKE ST 2957 W MADISON ST 2007 W LAKE ST 24 N CAMPBELL AVE 2645 W WILCOX ST 214 N ALBANY AVE 2739 W GLADYS AVE 2739 W GLADYS AVE 2936 W MADISON ST 519 N TROY ST 627 N AVERS AVE 2551 W LAKE ST 2339 W WARREN BLVD 2608 W ADAMS ST 2527 W LAKE ST 2528 W MAPPOLE AVE 600 N TRUMBULL AVE 2530 W MAPPOLE AVE 600 N TRUMBULL AVE 2530 W MAPPOLE AVE 1700 W MADISON ST 1658 W MADISON ST | Owned by City | C2-2 C1-2 RM-5 M1-2 RS-3 PD 575 RM-5 C1-2 RM-5 C1-2 RM-5 C1-2 C1-2 C1-2 C1-2 C1-2 C1-2 RT-4 RT-4 C1-2 RS-3 PMD 4 RT-4 RS-3 PMD 4 RS-3 PMD 4 RS-3 PMD 5 RS-3 PMD 6 RS-3 PMD 6 RS-3 PMD 6 RS-3 PMD 7 RS-3 PMD 6 RS-3 PMD 7 RS-3 PMD 6 RS-3 PMD 7 RS-3 PMD 1 RS-3 RS-3 RS-3 RS-3 RS-3 RS-3 RS-3 RS-3 | 27 NEAR WEST SIDE 27 NEAR WEST SIDE 27 NEAR WEST SIDE 27 NEAR WEST SIDE 27 HUMBOLDT PARK 27 EAST GARFIELD PARK 27 HUMBOLDT PARK 27 NEAR WEST SIDE 28 EAST GARFIELD PARK 27 EAST GARFIELD PARK 28 EAST GARFIELD PARK 29 EAST GARFIELD PARK 20 EAST GARFIELD PARK 21 EAST GARFIELD PARK 22 EAST GARFIELD PARK 23 EAST GARFIELD PARK 24 EAST GARFIELD PARK 25 EAST GARFIELD PARK 26 EAST GARFIELD PARK 27 EAST GARFIELD PARK 27 EAST GARFIELD PARK 28 HUMBOLDT PARK 29 HUMBOLDT PARK 21 HUMBOLDT PARK 21 HUMBOLDT PARK 27 NEAR WEST SIDE | Partially Verified Verified Verified Unverified Unverif | 10/22/1998 - 1/6/1999 - 1/6/1999 - 1/6/1999 - 1/6/1990 - 1/6/1990 - 1/6/1990 - 1/6/1990 - 1/6/1990 - 1/6/1990 - 1/6/1990 - 1/6/1990 - 1/6/1990 - 1/6/1990 - 1/6/1990 - 1/6/1990 - 1/6/1990 - 1/6/1990 - 1/6/1990 - 1/6/1990 - 1/6/1990 - 1/6/1990 - 1/6/1990 - 1/6/1990 - 1/6/1990 - 1/6/1990 - 1/6/1990 - 1/6/1990 - 1/6/1990 - 1/6/1990 - 1/6/1990 - 1/6/1990 - 1/6/1990 - 1/6/1990 - 1/6/1990 - 1/6/1990 - 1/6/1990 - 1/6/1990 - 1/6/1990 - 1/6/1990 - 1/6/1990 - 1/6/1990 - 1/6/1990 - 1/6/1990 - 1/6/1990 - 1/6/1990 - 1/6/1990 - 1/6/1990 - 1/6/1990 - 1/6/1990 - 1/6/1990 - 1/6/1990 - 1/6/1990 - 1/6/1990 - 1/6/1990 - 1/6/1990 - 1/6/1990 - 1/6/1990 - 1/6/1990 - 1/6/1990 - 1/6/1990 - 1/6/1990 - 1/6/1990 - 1/6/1990 - 1/6/1990 - 1/6/1990 - 1/6/1990 - 1/6/1990 - 1/6/1990 - 1/6/1990 - 1/6/1990 - 1/6/1990 - 1/6/1990 - 1/6/1990 - 1/6/1990 - 1/6/1990 - 1/6/1990 - 1/6/1990 - 1/6/1990 - 1/6/1990 - 1/6/1990 - 1/6/1990 - 1/6/1990 - 1/6/1990 - 1/6/1990 - 1/6/1990 - 1/6/1990 - 1/6/1990 - 1/6/1990 - 1/6/1990 - 1/6/1990 - 1/6/1990 - 1/6/1990 - 1/6/1990 - 1/6/1990 - 1/6/1990 - 1/6/1990 - 1/6/1990 - 1/6/1990 - 1/6/1990 - 1/6/1990 - 1/6/1990 - 1/6/1990 - 1/6/1990 - 1/6/1990 - 1/6/1990 - 1/6/1990 - 1/6/1990 - 1/6/1990 - 1/6/1990 - 1/6/1990 - 1/6/1990 - 1/6/1990 - 1/6/1990 - 1/6/1990 - 1/6/1990 - 1/6/1990 - 1/6/1990 - 1/6/1990 - 1/6/1990 - 1/6/1990 - 1/6/1990 - 1/6/1990 - 1/6/1990 - 1/6/1990 - 1/6/1990 - 1/6/1990 - 1/6/1990 - 1/6/1990 - 1/6/1990 - 1/6/1990 - 1/6/1990 - 1/6/1990 - 1/6/1990 - 1/6/1990 - 1/6/1990 - 1/6/1990 - 1/6/1990 - 1/6/1990 - 1/6/1990 - 1/6/1990 - 1/6/1990 - 1/6/1990 - 1/6/1990 - 1/6/1990 - 1/6/1990 - 1/6/1990 - 1/6/1990 - 1/6/1990 - 1/6/1990 - 1/6/1990 - 1/6/1990 - 1/6/1990 - 1/6/1990 - 1/6/1990 - 1/6/1990 - 1/6/1990 - 1/6/1990 - 1/6/1990 - 1/6/1990 - 1/6/1990 - 1/6/1990 - 1/6/1990 - 1/6/1990 - 1/6/1990 - 1/6/1990 - 1/6/1990 - 1/6/1990 - 1/6/1990 - 1/6/1990 - 1/6/1990 - 1/6/1990 - 1/6/1990 - 1/6/1990 - 1/6/1990 - 1/6/1990 - 1/6/1990 - 1/6/1990 - 1/6/1990 - 1/6/1990 - 1/6/1990 - 1/6/1990 - 1/6/1990 - 1/6/1990 - 1/6/1990 - 1/6/1990 |

| 16-12-320-023-0000 17-18-115-007-0000 | | | | | | |
|-----------------------------------------------------------------------------------------------------------------------------------------------------------------------------------------------------------------------------------------------------------------------------------------------------------------------------------------------------------------------------------------------------------------------------------------------------------------------------------------------------------------------------------------------------------------------------------------------------------------------------------------------------------------------------------------------------------|--------------------------------------------------------------------------------------------------------------------------------------------------------------------------------------------------------------------------------------------------------------------------------------------------------------------------------------------------------------------------------------------------------------------------------------------------------------------------------------------------------------------------------------------------------------------------------------------------------------------------------------------------------------------------------------------------------------------------------------------------------------------------------------------------------------------------------------------------------------------------------------------------------------------------------------------------------------------------------------------------------------------------------------------------------------------------------------------------------------------------------------------------------------------------------------------------------------------------------------------------------------------------------------------------------------------------------------------------------------------------------------------------------------------------------------------------------------------------------------------------------------------------------------------------------------------------------------------------------------------------------------------------------------------------------------------------------------------------------------------------------------------------------------------------------------------------------------------------------------------------------------------------------------------------------------------------------------------------------------------------------------------------------------------------------------------------------------------------------------------------------|-----------------------------------------------------------------------------------------------------------------------------------------------------------------------------------------------------------------------------------------------------------------------------------------------------------------------------------------------------------------------------------------------------------------------------------------------------------------------------------------------------------------------------------------------------------------------------------------------------------------------------------------------------------------------------------------------------------------------------------------------------------------------------------------------------------------------------------------------------------------------------------------------------|----------------------------------------------------------------------------------------------------------------------|--------------------------------------------------------------------------------------------------------------------------------------------------------------------------------------------------------------------------------------------------------------------------------------------------------------------------------------------------------------------------------------------------------------------------------------------------------------------------------------------------------------------------------------------------------------------------------------------------------------------------------------------------------------------------------------------------------------------------------------------------------------------------------------------------------------------------------------------------------------------------------------------------------------------------------------------------------------------------------------------------------------------------------------------------------------------------------------------------------------------------------------------------------------------------------------------------------------------------------------------------------------------------------------------------------------------------------------------------------------------------------------------------------------------------------------------------------------------------------------------------------------------------------------------------------------------------------------------------------------------------------------------------------------------------------------------------------------------------------------------------------------------------------------------------------------------------------------------------------------------------------------------------------------------------------------------------------------------------------------------------------------------------------------------------------------------------------------------------------------------------------|-------------------------------------------------------------------------------------------------------------------------------------------------------------------------------------------------------------------------------------------------------------------------------------------------------------------------------------------------------------------------------------------------------------------------------------------------------------------------------------------------------------------------------------------------------------------------------------------------------------------------------------------------------|---------------------------------|
| 17-18-115-007-0000 | 3054 W WASHINGTON BLVD | Owned by City - | RT-4 | 27 EAST GARFIELD PARK | Unverified | |
| | 211 S BELL AVE | Owned by City - | RM-5 | 27 NEAR WEST SIDE | Unverified | |
| 16-11-131-020-0000 | 417 N RIDGEWAY AVE | Owned by City - | RT-4 | 27 HUMBOLDT PARK | Unverified | |
| 16-11-131-019-0000 | 419 N RIDGEWAY AVE | Owned by City - | RT-4 | 27 HUMBOLDT PARK | Unverified | - |
| 16-11-132-001-0000 | 3659 W FERDINAND ST | Owned by City - | RT-4 | 27 HUMBOLDT PARK | Partially Verified | 10/6/1980 - |
| 16-11-125-019-0000 | 3618 W FRANKLIN BLVD | Owned by City - | RM-5 | 27 HUMBOLDT PARK | Unverified | - |
| 16-11-223-031-0000 | 524 N KEDZIE AVE | Owned by City - | RT-4 | 27 HUMBOLDT PARK | Partially Verified | 9/25/1972 - |
| 16-11-209-020-0000 | 650 N ST LOUIS AVE | Owned by City - | RS-3 | 27 HUMBOLDT PARK | Unverified | |
| 16-11-114-022-0000 | 654 N RIDGEWAY AVE | Owned by City - | RT-4 | 27 HUMBOLDT PARK | Unverified | |
| 16-11-201-038-0000 | 3510 W HURON ST | Owned by City - | RS-3 | 27 HUMBOLDT PARK | Partially Verified | 6/30/1978 - |
| 16-11-201-041-0000 | 3500 W HURON ST | Owned by City - | RS-3 | 27 HUMBOLDT PARK | Partially Verified | 2/1/1982 - |
| 16-11-105-031-0000 | 720 N LAWNDALE AVE | Owned by City - | RT-4 | 27 HUMBOLDT PARK | Unverified | |
| 16-11-201-022-0000 | 742 N ST LOUIS AVE | Owned by City - | RS-3 | 27 HUMBOLDT PARK | Partially Verified | 8/18/1977 - |
| 16-11-105-005-0000 | 3713 W CHICAGO AVE | Owned by City - | B3-2 | 27 HUMBOLDT PARK | Verified | 7/2/2014 - |
| 16-11-201-044-0000 | 3511 W CHICAGO AVE | Owned by City - | B3-1 | 27 HUMBOLDT PARK | Verified | 8/1/2002 - |
| 16-11-124-027-0000 | 554 N MONTICELLO AVE | Owned by City - | RT-4 | 27 HUMBOLDT PARK | Unverified | |
| 16-11-116-018-0000 | 3658 W OHIO ST | Owned by City - | RT-4 | 27 HUMBOLDT PARK | Partially Verified | 6/7/1979 - |
| 16-11-211-022-0000 | 3418 W OHIO ST | Owned by City - | RS-3 | 27 HUMBOLDT PARK | Partially Verified | 10/2/1986 - |
| 16-11-113-023-0000 | 619 N AVERS AVE | Owned by City - | RS-3 | 27 HUMBOLDT PARK | Partially Verified | 6/12/1984 - |
| 16-11-114-011-0000 | 625 N HAMLIN AVE | Owned by City - | RT-4 | 27 HUMBOLDT PARK | Unverified | _ |
| 16-12-111-011-0000 | 428 N WHIPPLE ST | Owned by City - | C1-2 | 27 HUMBOLDT PARK | Unverified | _ |
| 17-17-102-008-0000 | 1431 W MADISON ST | Owned by City Y | C2-2 | 27 NEAR WEST SIDE | Partially Verified | _ |
| 17-17-102-007-0000 | 1447 W MADISON ST | Owned by City Y | C2-2 | 27 NEAR WEST SIDE | Partially Verified | - |
| 17-17-102-029-0000 | 1446 W MONROE ST | Owned by City Y | C2-2 | 27 NEAR WEST SIDE | Partially Verified | |
| 16-12-421-064-0000 | 2755 W WASHINGTON BLVD | Owned by City - | RT-4 | 27 EAST GARFIELD PARK | Verified | 3/4/1999 - |
| 16-02-329-005-0000 | 847 N HAMLIN AVE | Owned by City - | RS-3 | 27 HUMBOLDT PARK | Unverified | _ |
| 16-02-330-044-0000 | 3700 W CHICAGO AVE | Owned by City - | B3-2 | 27 HUMBOLDT PARK | Unverified | _ |
| 16-02-425-014-0000 | 3343 W IOWA ST | Owned by City - | RS-3 | 27 HUMBOLDT PARK | Unverified | _ |
| 16-02-420-038-0000 | 3522 W CHICAGO AVE | Owned by City - | B3-1 | 27 HUMBOLDT PARK | Verified | 3/9/2001 - |
| 17-07-323-026-0000 | 2054 W WASHINGTON BLVD | Owned by City - | RT-4 | 27 NEAR WEST SIDE | Unverified | - |
| 16-02-306-038-0000 | 1130 N MONTICELLO AVE | Owned by City - | RS-3 | 27 HUMBOLDT PARK | Unverified | _ |
| 16-02-313-037-0000 | 1020 N RIDGEWAY AVE | Owned by City - | RS-3 | 27 HUMBOLDT PARK | Unverified | _ |
| 16-12-326-058-0000 | 2957 W WASHINGTON BLVD | Owned by City - | RT-4 | 27 EAST GARFIELD PARK | Partially Verified | _ |
| 16-13-201-006-0000 | 2627 W MADISON ST | Owned by City - | RM-5 | 27 EAST GARFIELD PARK | Unverified | _ |
| 16-13-201-012-0000 | 2630 W MONROE ST | Owned by City - | RM-5 | 27 EAST GARFIELD PARK | Unverified | - |
| 16-13-201-013-0000 | 2628 W MONROE ST | Owned by City - | RM-5 | 27 EAST GARFIELD PARK | Unverified | |
| 16-12-427-019-0000 | 2523 W WARREN BLVD | Owned by City - | RT-4 | 27 NEAR WEST SIDE | Unverified | _ |
| 16-13-201-017-0000 | 2620 W MONROE ST | Owned by City - | RM-5 | 27 EAST GARFIELD PARK | Unverified | |
| 16-13-201-019-0000 | 2606 W MONROE ST | Owned by City - | RM-5 | 27 EAST GARFIELD PARK | Unverified | |
| 16-12-320-001-0000 | 133 N ALBANY AVE | Owned by City - | M1-2 | 27 EAST GARFIELD PARK | Partially Verified | 5/6/1999 - |
| 16-12-320-005-0000 | 3041 W LAKE ST | Owned by City - | M1-2 | 27 EAST GARFIELD PARK | Verified | 1/6/1999 - |
| 16-13-104-005-0000 | 33 S SACRAMENTO BLVD | Owned by City - | RT-4 | 27 EAST GARFIELD PARK | Unverified | 1,0,1555 |
| 16-13-203-005-0000 | 2445 W MADISON ST | Owned by City - | B3-3 | 27 NEAR WEST SIDE | Unverified | |
| 16-12-419-008-0000 | 2561 W MAYPOLE AVE | Owned by City - | M1-1 | 27 NEAR WEST SIDE | Unverified | |
| 16-13-209-008-0000 | 2643 W WILCOX ST | Owned by City - | M1-2 | 27 EAST GARFIELD PARK | Unverified | |
| 16-13-123-031-0000 | 2840 W VAN BUREN ST | Owned by City - | C1-3 | 27 EAST GARFIELD PARK | Verified | 10/11/1991 - |
| 16-13-209-035-0000 | 2618 W ADAMS ST | | M1-2 | 27 EAST GARFIELD PARK | Unverified | 10/11/1991 |
| | 220 N ALBANY AVE | Owned by City - Owned by City - | RT-4 | 27 EAST GARFIELD PARK | Unverified | |
| 16-12-312-029-0000 16-13-132-027-0000 | 2822 W HARRISON ST | Owned by City - | C1-2 | 27 EAST GARFIELD PARK 27 EAST GARFIELD PARK | Unverified | - |
| | | | | | | |
| 16-12-416-029-0000 16-12-416-030-0000 | 2560 W MAYPOLE AVE 2558 W MAYPOLE AVE | | PMD 4 PMD 4 | 27 NEAR WEST SIDE 27 NEAR WEST SIDE | Unverified | 8/27/1976 - |
| | | Owned by City - | | | Partially Verified | 8/27/1970 - |
| 16-12-416-031-0000 | 2556 W MAYPOLE AVE | Owned by City - | PMD 4 | 27 NEAR WEST SIDE | Unverified | - |
| 16-12-416-014-0000 | 2531 W LAKE ST | Owned by City - | PMD 4 | 27 NEAR WEST SIDE | Unverified | - |
| 16-12-416-021-0000 | 2511 W LAKE ST | Owned by city | PMD 4 | 27 NEAR WEST SIDE | Unverified | - |
| 16-12-416-022-0000 | 2509 W LAKE ST | Owned by City - | PMD 4 | 27 NEAR WEST SIDE | Unverified | - |
| 16-12-329-039-0000 | 3016 W MADISON ST | Owned by City - | B3-2 | 27 EAST GARFIELD PARK | Unverified | |
| 16-12-331-035-0000 | 2830 W MADISON ST | Owned by City - | C1-2 | 27 EAST GARFIELD PARK | Unverified | - |
| 16-13-216-010-0000 | 2735 W JACKSON BLVD | Owned by City - | RT-4 | 27 EAST GARFIELD PARK | Partially Verified | 6/11/1980 - |
| 16-11-124-040-0000 | 518 N MONTICELLO AVE | Owned by City - | RT-4 | 27 HUMBOLDT PARK | Unverified | |
| 16-11-131-016-0000 | 427 N RIDGEWAY AVE | Owned by City - | RT-4 | 27 HUMBOLDT PARK | Verified | 3/2/2001 - |
| 16-11-216-010-0000 | 519 N CENTRAL PARK AVE | Owned by City - | RT-4 | 27 HUMBOLDT PARK | Unverified | - |
| 16-11-225-004-0000 | 3501 W FRANKLIN BLVD | Owned by City - | RM-5 | 27 HUMBOLDT PARK | Unverified | |
| 16-11-226-001-0000 | 3459 W FRANKLIN BLVD | Owned by City - | RM-5 | 27 HUMBOLDT PARK | Unverified | |
| 16-12-416-041-0000 | 2528 W MAYPOLE AVE | Owned by City - | PMD 4 | 27 NEAR WEST SIDE | Unverified | |
| 17-18-101-022-0000 | 12 S LEAVITT ST | Owned by City - | B3-3 | 27 NEAR WEST SIDE | Unverified | - |
| 16-12-317-008-0000 | 3139 W LAKE ST | Owned by City - | C3-1 | 27 EAST GARFIELD PARK | | |
| 17-18-107-008-0000 | 2245 W MONROE ST | | | | Unverified | |
| | | Owned by City - | RM-5 | 27 NEAR WEST SIDE | Unverified | - |
| 17-18-107-010-0000 | 2241 W MONROE ST | Owned by City - | RM-5 | 27 NEAR WEST SIDE 27 NEAR WEST SIDE | Unverified Unverified | - |
| 17-18-107-027-0000 | 2241 W MONROE ST 2244 W ADAMS ST | Owned by City - Owned by City - | RM-5 RM-5 | 27 NEAR WEST SIDE 27 NEAR WEST SIDE 27 NEAR WEST SIDE | Unverified Unverified Verified | 7/18/1974 - |
| 17-18-107-027-0000 16-11-210-006-0000 | 2241 W MONROE ST 2244 W ADAMS ST 641 N ST LOUIS AVE | Owned by City - Owned by City - Owned by City - | RM-5 RM-5 RS-3 | 27 NEAR WEST SIDE 27 NEAR WEST SIDE 27 NEAR WEST SIDE 27 HUMBOLDT PARK | Unverified Unverified Verified Verified | 7/18/1974 - 8/11/2003 - |
| 17-18-107-027-0000 16-11-210-006-0000 16-11-124-020-0000 | 2241 W MONROE ST 2244 W ADAMS ST 641 N ST LOUIS AVE 515 N LAWNDALE AVE | Owned by City - Owned by City - Owned by City - Owned by City - | RM-5 RM-5 RS-3 RT-4 | 27 NEAR WEST SIDE 27 NEAR WEST SIDE 27 NEAR WEST SIDE 27 HUMBOLDT PARK 27 HUMBOLDT PARK | Unverified Unverified Verified Verified Unverified | |
| 17-18-107-027-0000 16-11-210-006-0000 16-11-124-020-0000 16-11-131-038-0000 | 2241 W MONROE ST 2244 W ADAMS ST 641 N ST LOUIS AVE 515 N LAWNDALE AVE 430 N LAWNDALE AVE | Owned by City - | RM-5 RM-5 RS-3 RT-4 RT-4 | 27 NEAR WEST SIDE 27 NEAR WEST SIDE 27 NEAR WEST SIDE 27 HUMBOLDT PARK 27 HUMBOLDT PARK 27 HUMBOLDT PARK | Unverified Unverified Verified Verified Unverified Unverified | |
| 17-18-107-027-0000 16-11-210-006-0000 16-11-124-020-0000 16-11-131-038-0000 16-11-131-033-0000 | 2241 W MONROE ST 2244 W ADAMS ST 641 N ST LOUIS AVE 515 N LAWNDALE AVE 430 N LAWNDALE AVE 444 N LAWNDALE AVE | Owned by City - | RM-5 RM-5 RS-3 RT-4 RT-4 RT-4 | 27 NEAR WEST SIDE 27 NEAR WEST SIDE 27 NEAR WEST SIDE 27 HUMBOLDT PARK | Unverified Unverified Verified Verified Unverified Unverified Unverified | 8/11/2003 - - |
| 17-18-107-027-0000 16-11-210-006-0000 16-11-124-020-0000 16-11-131-038-0000 16-11-131-038-0000 16-11-124-016-0000 | 2241 W MONROE ST 2244 W ADAMS ST 641 N ST LOUIS AVE 515 N LAWNDALE AVE 430 N LAWNDALE AVE 444 N LAWNDALE AVE 525 N LAWNDALE AVE | Owned by City - | RM-5 RM-5 RS-3 RT-4 RT-4 RT-4 | 27 NEAR WEST SIDE 27 NEAR WEST SIDE 27 NEAR WEST SIDE 27 HUMBOLDT PARK | Unverified Unverified Verified Verified Unverified Unverified Unverified Partially Verified | 8/11/2003 - 9/26/1973 - |
| 17-18-107-027-0000 16-11-210-006-0000 16-11-124-020-0000 16-11-131-038-0000 16-11-131-038-0000 16-11-124-016-0000 16-11-121-001-0000 | 2241 W MONROE ST 2244 W ADAMS ST 641 N ST LOUIS AVE 515 N LAWNDALE AVE 430 N LAWNDALE AVE 444 N LAWNDALE AVE 525 N LAWNDALE AVE 555 N AVERS AVE | Owned by City | RM-5 RM-5 RS-3 RT-4 RT-4 RT-4 RT-4 RS-3 | 27 NEAR WEST SIDE 27 NEAR WEST SIDE 27 NEAR WEST SIDE 27 HUMBOLDT PARK | Unverified Unverified Verified Verified Unverified Unverified Unverified Partially Verified Partially Verified | 8/11/2003 - - |
| 17-18-107-027-0000 16-11-210-006-0000 16-11-124-020-0000 16-11-131-038-0000 16-11-131-038-0000 16-11-124-016-00000 16-11-121-001-00000 16-11-103-032-0000 | 2241 W MONROE ST 2244 W ADAMS ST 641 N ST LOUIS AVE 515 N LAWNDALE AVE 430 N LAWNDALE AVE 444 N LAWNDALE AVE 525 N LAWNDALE AVE 555 N AWRDALE AVE 575 N AWRDALE AVE 575 N AWRDALE AVE | Owned by City - | RM-5 RM-5 RS-3 RT-4 RT-4 RT-4 RT-4 RS-3 RT-4 | 27 NEAR WEST SIDE 27 NEAR WEST SIDE 27 NEAR WEST SIDE 27 HUMBOLDT PARK | Unverified Unverified Verified Verified Unverified Unverified Unverified Partially Verified Partially Verified Unverified | 8/11/2003 - 9/26/1973 - |
| 17-18-107-027-0000 16-11-210-006-0000 16-11-124-020-0000 16-11-131-038-0000 16-11-131-033-0000 16-11-124-016-0000 16-11-121-001-0000 16-11-103-032-00000 16-11-103-032-00000 | 2241 W MONROE ST 2244 W ADAMS ST 641 N ST LOUIS AVE 515 N LAWNDALE AVE 430 N LAWNDALE AVE 444 N LAWNDALE AVE 525 N LAWNDALE AVE 525 N AVERS AVE 714 N HAMLIN AVE 740 N HAMLIN AVE | Owned by City | RM-5 RM-5 RS-3 RT-4 RT-4 RT-4 RT-4 RS-3 RT-4 | 27 NEAR WEST SIDE 27 NEAR WEST SIDE 27 NEAR WEST SIDE 27 HUMBOLDT PARK | Unverified Unverified Verified Verified Unverified Unverified Unverified Partially Verified Partially Verified Unverified Unverified Unverified Unverified Unverified | 8/11/2003 - 9/26/1973 - |
| 17-18-107-027-0000 16-11-210-006-0000 16-11-124-020-0000 16-11-131-038-0000 16-11-131-038-0000 16-11-131-038-0000 16-11-121-001-0000 16-11-103-032-0000 16-11-103-032-0000 16-11-102-005-0000 | 2241 W MONROE ST 2244 W ADAMS ST 641 N ST LOUIS AVE 515 N LAWNDALE AVE 430 N LAWNDALE AVE 444 N LAWNDALE AVE 525 N LAWNDALE AVE 525 N LAWNDALE AVE 525 N AVERS AVE 714 N HAMLIN AVE 3825 W CHICAGO AVE | Owned by City | RM-5 RM-5 RS-3 RT-4 RT-4 RT-4 RS-3 RT-4 RT-4 RT-4 | 27 NEAR WEST SIDE 27 NEAR WEST SIDE 27 NEAR WEST SIDE 27 HUMBOLDT PARK | Unverified Unverified Verified Verified Verified Unverified Unverified Unverified Unverified Partially Verified Partially Verified Unverified Unverified Unverified Unverified | 8/11/2003 |
| 17-18-107-027-0000 16-11-210-006-0000 16-11-124-020-0000 16-11-131-038-0000 16-11-131-038-0000 16-11-124-016-0000 16-11-121-001-0000 16-11-103-032-0000 16-11-103-023-0000 16-11-103-005-0000 16-11-217-013-0000 | 2241 W MONROE ST 2244 W ADAMS ST 641 N ST LOUIS AVE 515 N LAWNDALE AVE 430 N LAWNDALE AVE 444 N LAWNDALE AVE 525 N LAWNDALE AVE 525 N LAWNDALE AVE 540 N LAWNDALE AVE 540 N AVERS AVE 740 N HAMLIN AVE 3825 W CHICAGO AVE 548 N ST LOUIS AVE | Owned by City - | RM-5 RM-5 RS-3 RT-4 RT-4 RT-4 RS-3 RT-4 B3-2 RT-4 | 27 NEAR WEST SIDE 27 NEAR WEST SIDE 27 NEAR WEST SIDE 27 HUMBOLDT PARK | Unverified Unverified Verified Verified Unverified Unverified Unverified Unverified Partially Verified Unverified Unverified Unverified Unverified Unverified Partially Verified Partially Verified | 8/11/2003 9/26/1973 - 8/24/1979 |
| 17-18-107-027-0000 16-11-210-000-00000 16-11-124-020-0000 16-11-131-038-0000 16-11-131-033-0000 16-11-124-016-0000 16-11-121-001-0000 16-11-103-032-0000 16-11-103-032-0000 16-11-103-012-00000 16-11-103-012-00000 16-11-1218-010000 | 2241 W MONROE ST 2244 W ADAMS ST 641 N ST LOUIS AVE 515 N LAWNDALE AVE 430 N LAWNDALE AVE 444 N LAWNDALE AVE 525 N LAWNDALE AVE 525 N AVERS AVE 744 N HAMLIN AVE 740 N HAMLIN AVE 3825 W CHICAGO AVE 548 N ST LOUIS AVE 545 N ST LOUIS AVE | Owned by City | RM-5 RM-5 RS-3 RT-4 RT-4 RT-4 RT-4 RS-3 RT-4 B3-2 RT-4 | 27 NEAR WEST SIDE 27 NEAR WEST SIDE 27 NEAR WEST SIDE 27 HUMBOLDT PARK | Unverified Unverified Verified Verified Unverified Unverified Unverified Partially Verified Unverified Unverified Unverified Unverified Unverified Unverified Partially Verified Partially Verified Partially Verified | 8/11/2003 |
| 17-18-107-027-0000 16-11-210-006-0000 16-11-1214-020-0000 16-11-131-038-0000 16-11-131-038-0000 16-11-131-038-0000 16-11-121-001-0000 16-11-103-032-0000 16-11-103-032-0000 16-11-102-005-0000 16-11-11-1218-001-0000 16-11-11-118-001-0000 16-11-118-001-0000 | 2241 W MONROE ST 2244 W ADAMS ST 641 N ST LOUIS AVE 515 N LAWNDALE AVE 430 N LAWNDALE AVE 444 N LAWNDALE AVE 525 N LAWNDALE AVE 525 N LAWNDALE AVE 555 N AVERS AVE 714 N HAMLIN AVE 740 N HAMLIN AVE 3825 W CHICAGO AVE 548 N ST LOUIS AVE 545 N ST LOUIS AVE 3650 W OHIO ST | Owned by City | RM-5 RM-5 RS-3 RT-4 RT-4 RT-4 RS-3 RT-4 RT-4 B3-2 RT-4 RT-4 RT-4 | 27 NEAR WEST SIDE 27 NEAR WEST SIDE 27 NEAR WEST SIDE 27 HUMBOLDT PARK | Unverified Unverified Verified Verified Verified Unverified | 8/11/2003 9/26/1973 - 8/24/1979 |
| 17-18-107-027-0000 16-11-210-006-0000 16-11-131-038-0000 16-11-131-038-0000 16-11-131-038-0000 16-11-124-016-0000 16-11-124-010-0000 16-11-103-032-0000 16-11-103-023-0000 16-11-218-001-0000 16-11-218-001-0000 16-11-218-001-0000 16-11-113-036-0000 | 2241 W MONROE ST 2244 W ADAMS ST 641 N ST LOUIS AVE 515 N LAWNDALE AVE 430 N LAWNDALE AVE 444 N LAWNDALE AVE 525 N LAWNDALE AVE 525 N LAWNDALE AVE 525 N LAWNDALE AVE 544 N AWRLIN AVE 740 N HAMLIN AVE 545 N ST LOUIS AVE 545 N ST LOUIS AVE 5460 W OHIO ST 616 N HAMLIN AVE | Owned by City | RM-5 RM-5 RS-3 RT-4 RT-4 RT-4 RS-3 RT-4 B3-2 RT-4 RT-4 RT-4 | 27 NEAR WEST SIDE 27 NEAR WEST SIDE 27 NEAR WEST SIDE 27 HUMBOLDT PARK | Unverified Unverified Verified Verified Unverified Unverified Unverified Unverified Unverified Partially Verified Unverified Unverified Unverified Unverified Partially Verified Partially Verified Verified Unverified Unverified Unverified Unverified Unverified | 8/11/2003 9/26/1973 - 8/24/1979 |
| 17-18-107-027-0000 16-11-210-006-0000 16-11-124-020-0000 16-11-131-038-0000 16-11-131-033-0000 16-11-124-016-0000 16-11-103-032-0000 16-11-103-032-0000 16-11-103-032-0000 16-11-217-013-0000 16-11-217-013-0000 16-11-218-001-0000 16-11-116-022-0000 16-11-113-036-0000 16-11-113-036-0000 16-11-111-014-0000 | 2241 W MONROE ST 2244 W ADAMS ST 641 N ST LOUIS AVE 515 N LAWNDALE AVE 430 N LAWNDALE AVE 441 N LAWNDALE AVE 525 N LAWNDALE AVE 525 N AVERS AVE 741 N HAMLIN AVE 740 N HAMLIN AVE 3825 W CHICAGO AVE 548 N ST LOUIS AVE 545 N ST LOUIS AVE 565 N V OHIO ST 616 N HAMLIN AVE 426 N WHIPPLE ST | Owned by City | RM-5 RM-5 RS-3 RT-4 RT-4 RT-4 RS-3 RT-4 RT-4 B3-2 RT-4 RT-4 RT-4 RT-4 | 27 NEAR WEST SIDE 27 NEAR WEST SIDE 27 NEAR WEST SIDE 27 HUMBOLDT PARK | Unverified Unverified Verified Verified Unverified | 8/11/2003 9/26/1973 - 8/24/1979 |
| 17-18-107-027-0000 16-11-124-000000 16-11-124-000000 16-11-131-038-0000 16-11-131-038-0000 16-11-131-038-0000 16-11-121-001-0000 16-11-103-032-0000 16-11-103-032-0000 16-11-102-005-0000 16-11-101-0000 16-11-11-101-0000 16-11-11-11-11-11-11-11-11-11-11-11-11-1 | 2241 W MONROE ST 2244 W ADAMS ST 641 N ST LOUIS AVE 515 N LAWNDALE AVE 430 N LAWNDALE AVE 444 N LAWNDALE AVE 525 N LAWNDALE AVE 525 N LAWNDALE AVE 555 N AVERS AVE 714 N HAMLIN AVE 740 N HAMLIN AVE 3825 W CHICAGO AVE 548 N ST LOUIS AVE 3650 W OHIO ST 616 N HAMLIN AVE 26 N WHIPPLE ST 2824 W PHILTON ST | Owned by City | RM-5 RM-5 RF-3 RT-4 RT-4 RT-4 RT-4 RT-4 B3-2 RT-4 RT-4 RT-4 RT-4 RT-4 RT-4 | 27 NEAR WEST SIDE 27 NEAR WEST SIDE 27 NEAR WEST SIDE 27 HUMBOLDT PARK | Unverified Unverified Verified Verified Verified Unverified | 8/11/2003 |
| 17-18-107-027-0000 16-11-210-006-0000 16-11-124-020-0000 16-11-131-038-0000 16-11-131-038-0000 16-11-124-016-0000 16-11-124-016-0000 16-11-103-032-0000 16-11-103-023-0000 16-11-218-001-00000 16-11-218-001-00000 16-11-218-001-00000 16-11-218-001-00000 16-11-113-036-00000 16-11-113-036-00000 16-11-117-018-0000000000000000000000000000 | 2241 W MONROE ST 2244 W ADAMS ST 641 N ST LOUIS AVE 515 N LAWNDALE AVE 430 N LAWNDALE AVE 443 N LAWNDALE AVE 525 N LAWNDALE AVE 525 N LAWNDALE AVE 525 N AVERS AVE 740 N HAMLIN AVE 3825 W CHICAGO AVE 548 N ST LOUIS AVE 545 N ST LOUIS AVE 545 N ST LOUIS AVE 546 N ST LOUIS AVE 547 N ST LOUIS AVE 548 N ST LOUIS AVE 548 N ST LOUIS AVE 548 N ST LOUIS AVE 549 N ST LOUIS AVE 549 N ST LOUIS AVE 549 N ST LOUIS AVE 541 N ST LOUIS AVE 541 N ST LOUIS AVE 541 N ST LOUIS AVE 542 N W HIPPLE ST 2824 W FULTON ST | Owned by City | RM-5 RM-5 RS-3 RT-4 RT-4 RT-4 RT-4 RT-4 RT-4 RT-4 RT-4 | 27 NEAR WEST SIDE 27 NEAR WEST SIDE 27 NEAR WEST SIDE 27 HUMBOLDT PARK 27 | Unverified Unverified Verified Verified Unverified Partially Verified Partially Verified Verified Unverified | 8/11/2003 9/26/1973 - 8/24/1979 |
| 17-18-107-027-0000 16-11-210-000-00000 16-11-124-020-0000 16-11-131-038-0000 16-11-131-033-0000 16-11-124-016-0000 16-11-103-032-0000 16-11-103-032-0000 16-11-103-032-0000 16-11-217-013-0000 16-11-217-013-0000 16-11-218-001-0000 16-11-116-022-0000 16-11-113-036-0000 16-12-111-014-0000 16-12-111-014-0000 16-12-111-014-0000 16-12-111-014-0000 16-12-111-014-0000 17-17-102-020-0000 17-17-102-026-0000 | 2241 W MONROE ST 2244 W ADAMS ST 641 N ST LOUIS AVE 515 N LAWNDALE AVE 430 N LAWNDALE AVE 441 N LAWNDALE AVE 525 N LAWNDALE AVE 525 N AVERS AVE 741 N HAMLIN AVE 740 N HAMLIN AVE 3825 W CHICAGO AVE 548 N ST LOUIS AVE 545 N ST LOUIS AVE 5650 W OHIO ST 616 N HAMLIN AVE 426 N WHIPPLE ST 2824 W FULTON ST 17 S LAFLIN ST 1456 W MONROE ST | Owned by City | RM-5 RM-5 RS-3 RT-4 RT-4 RT-4 RT-4 RT-4 RT-4 RT-4 RT-4 | 27 NEAR WEST SIDE 27 NEAR WEST SIDE 27 NEAR WEST SIDE 27 NEAR WEST SIDE 27 HUMBOLDT PARK 28 HUMBOLDT PARK 29 HUMBOLDT PARK 21 HUMBOLDT PARK 21 HUMBOLDT PARK 22 HUMBOLDT PARK 23 HUMBOLDT PARK 24 HUMBOLDT PARK 25 HUMBOLDT PARK 26 HUMBOLDT PARK 27 HUMBOLDT PARK 27 HUMBOLDT PARK 28 HUMBOLDT PARK 29 HUMBOLDT PARK 21 HUMBOLDT PARK 21 HUMBOLDT PARK 21 HUMBOLDT PARK 22 HUMBOLDT PARK 23 HUMBOLDT PARK 24 HUMBOLDT PARK 25 HUMBOLDT PARK 26 HUMBOLDT PARK 27 HUMBOLDT PARK 27 HUMBOLDT PARK 27 HUMBOLDT PARK 27 HUMBOLDT PARK 28 HUMBOLDT PARK 29 HUMBOLDT PARK 21 HUMBOLDT PARK 21 HUMBOLDT PARK 21 HUMBOLDT PARK 21 HUMBOLDT PARK 22 HUMBOLDT PARK 23 HUMBOLDT PARK 24 HUMBOLDT PARK 25 HUMBOLDT PARK 26 HUMBOLDT PARK 27 HUMBOLDT PARK 28 HUMBOLDT PARK 29 HUMBOLDT PARK 21 | Unverified Unverified Verified Verified Verified Unverified Partially Verified Partially Verified | 8/11/2003 |
| 17-18-107-027-0000 16-11-124-020-0000 16-11-124-020-0000 16-11-131-038-0000 16-11-131-038-0000 16-11-131-038-0000 16-11-121-001-0000 16-11-103-032-0000 16-11-103-032-0000 16-11-102-005-0000 16-11-101-0000 16-11-11-101-0000 16-11-11-11-0000 16-11-11-11-0000 16-11-11-11-00000 16-11-11-11-00000 16-11-11-11-00000 16-11-11-11-00000 16-11-11-11-00000 16-11-11-11-000000 17-17-102-0000000 17-17-102-020-00000 17-17-102-026-00000 17-17-102-045-00000 | 2241 W MONROE ST 2244 W ADAMS ST 641 N ST LOUIS AVE 515 N LAWNDALE AVE 430 N LAWNDALE AVE 444 N LAWNDALE AVE 525 N LAWNDALE AVE 525 N LAWNDALE AVE 525 N AVEN AVE 740 N HAMLIN AVE 740 N HAMLIN AVE 545 N ST LOUIS AVE 545 N ST LOUIS AVE 546 N ST LOUIS AVE 426 N WHIPPLE ST 2824 W FULTON ST 175 LAFLIN ST 1456 W MONROE ST 1426 W MONROE ST | Owned by City - | RM-5 RM-5 RS-3 RT-4 RT-4 RT-4 RT-4 RT-4 RT-4 RT-4 RT-4 | 27 NEAR WEST SIDE 27 NEAR WEST SIDE 27 NEAR WEST SIDE 27 HUMBOLDT PARK 27 NEAR WEST SIDE 27 NEAR WEST SIDE | Unverified Unverified Verified Verified Verified Unverified Partially Verified Unverified Unverified Unverified Unverified Unverified Unverified Partially Verified Partially Verified Partially Verified Partially Verified | 8/11/2003 |
| 17-18-107-027-0000 16-11-210-006-0000 16-11-124-020-0000 16-11-131-038-0000 16-11-131-038-0000 16-11-121-001-0000 16-11-121-001-0000 16-11-103-032-0000 16-11-103-032-0000 16-11-103-005-0000 16-11-103-005-0000 16-11-218-001-0000 16-11-218-001-0000 16-11-218-001-0000 16-11-110-022-00000 16-11-110-102-00000 17-17-102-040-00000 17-17-102-045-00000 17-17-102-045-00000 17-17-102-045-00000 17-17-102-045-00000 17-17-102-045-00000 17-17-102-045-00000 | 2241 W MONROE ST 2244 W ADAMS ST 641 N ST LOUIS AVE 515 N LAWNDALE AVE 430 N LAWNDALE AVE 443 N LAWNDALE AVE 525 N LAWNDALE AVE 525 N LAWNDALE AVE 535 N AVERS AVE 740 N HAMLIN AVE 3825 W CHICAGO AVE 548 N ST LOUIS AVE 545 N ST LOUIS AVE 546 N ST LOUIS AVE 547 N ST LOUIS AVE 548 N ST LOUIS AVE 548 N ST LOUIS AVE 548 N ST LOUIS AVE 549 N ST LOUIS AVE 549 N ST LOUIS AVE 5410 N ST LOUIS AVE 545 N ST LOUIS AVE 546 N WHIPPLE ST 1828 W W FULTON ST 175 LAFLIN ST 1456 W MONROE ST 1426 W MONROE ST 1424 W MONROE ST | Owned by City | RM-5 RM-5 RS-3 RT-4 RT-4 RT-4 RT-4 RT-4 RT-4 RT-4 RT-4 | 27 NEAR WEST SIDE 27 NEAR WEST SIDE 27 NEAR WEST SIDE 27 HUMBOLDT PARK 27 NEAR WEST SIDE | Unverified Unverified Verified Verified Unverified Partially Verified Partially Verified Partially Verified Unverified Unverified Unverified Unverified Partially Verified Partially Verified Partially Verified Partially Verified Partially Verified | 8/11/2003 |
| 17-18-107-027-0000 16-11-210-000-00000 16-11-124-020-0000 16-11-131-038-0000 16-11-131-038-0000 16-11-131-030-0000 16-11-121-001-0000 16-11-103-032-0000 16-11-103-032-0000 16-11-103-032-0000 16-11-1103-032-0000 16-11-116-005-0000 16-11-116-022-0000 16-11-116-022-0000 16-11-111-014-0000 16-12-07-0000 17-17-102-045-0000 17-17-102-045-0000 17-17-102-045-0000 17-17-102-045-0000 17-17-102-045-0000 17-17-102-045-0000 17-17-102-045-0000 17-17-102-045-0000 17-17-102-045-0000 | 2241 W MONROE ST 2244 W ADAMS ST 641 N ST LOUIS AVE 515 N LAWNDALE AVE 430 N LAWNDALE AVE 444 N LAWNDALE AVE 525 N LAWNDALE AVE 525 N AVERS AVE 744 N HAMLIN AVE 740 N HAMLIN AVE 3825 W CHICAGO AVE 548 N ST LOUIS AVE 545 N ST LOUIS AVE 5650 W OHIO ST 616 N HAMLIN AVE 426 N WHIPPLE ST 2824 W FULTON ST 175 LAFLIN ST 1426 W MONROE ST 1426 W MONROE ST 1424 W MONROE ST 195 LAFLIN ST | Owned by City | RM-5 RM-5 RS-3 RT-4 RT-4 RT-4 RT-4 RT-4 RT-4 RT-4 RT-4 | 27 NEAR WEST SIDE 27 NEAR WEST SIDE 27 NEAR WEST SIDE 27 NEAR WEST SIDE 27 HUMBOLDT PARK 28 HUMBOLDT PARK 29 HUMBOLDT PARK 21 HUMBOLDT PARK 21 HUMBOLDT PARK 22 NEAR WEST SIDE 27 NEAR WEST SIDE | Unverified Unverified Verified Verified Verified Unverified Partially Verified | 8/11/2003 |
| 17-18-107-027-0000 16-11-121-000000000000000000000000000000 | 2241 W MONROE ST 2244 W ADAMS ST 641 N ST LOUIS AVE 515 N LAWNDALE AVE 430 N LAWNDALE AVE 443 N LAWNDALE AVE 525 N LAWNDALE AVE 525 N AVERS AVE 714 N HAMLIN AVE 740 N HAMLIN AVE 545 N ST LOUIS AVE 545 N ST LOUIS AVE 546 N ST LOUIS AVE 267 N WHIPPLE ST 2824 W FULTON ST 175 LAFLIN ST 1456 W MONROE ST 1426 W MONROE ST 1426 LAFLIN ST 195 LAFLIN ST 196 LAFLIN ST 197 LAFLIN ST 1456 W MONROE ST 1426 W MONROE ST 1426 HAMLIN AVE 835 N HAMLIN AVE | Owned by City - Owned by City Y | RM-5 RM-5 RS-3 RT-4 RT-4 RT-4 RT-4 RT-4 RT-4 RT-4 RT-4 | 27 NEAR WEST SIDE 27 NEAR WEST SIDE 27 NEAR WEST SIDE 27 HUMBOLDT PARK 27 NEAR WEST SIDE | Unverified Unverified Verified Verified Verified Unverified Partially Verified Partially Verified Unverified Unverified Unverified Unverified Unverified Partially Verified Partially Verified Partially Verified Partially Verified Partially Verified Unverified Unverified Unverified Unverified Unverified Unverified Unverified | 8/11/2003 |
| 17-18-107-027-0000 16-11-210-006-0000 16-11-124-020-0000 16-11-131-038-0000 16-11-131-038-0000 16-11-131-033-0000 16-11-124-016-0000 16-11-103-032-0000 16-11-103-032-0000 16-11-103-005-0000 16-11-103-005-0000 16-11-218-001-0000 16-11-218-001-0000 16-11-116-022-0000 16-11-116-022-0000 16-11-110-0000 16-11-117-102-00000 17-17-102-00000 17-17-102-046-0000 17-17-102-046-0000 17-17-102-041-0000 17-17-102-041-0000 18-02-329-046-0000 16-02-329-046-0000 16-02-329-046-0000 | 2241 W MONROE ST 2244 W ADAMS ST 641 N ST LOUIS AVE 515 N LAWNDALE AVE 430 N LAWNDALE AVE 443 N LAWNDALE AVE 525 N LAWNDALE AVE 525 N LAWNDALE AVE 535 N AVERS AVE 740 N HAMLIN AVE 3825 W CHICAGO AVE 548 N ST LOUIS AVE 545 N ST LOUIS AVE 545 N ST LOUIS AVE 546 N W HIPPLE ST 2824 W FULTON ST 175 LAFLIN ST 1456 W MONROE ST 1426 W MONROE ST 195 LAFLIN ST 1835 N HAMLIN SY 848 N RIOGEWAY AVE | Owned by City | RM-5 RM-5 RS-3 RT-4 RT-4 RT-4 RT-4 RT-4 RT-4 RT-4 RT-4 | 27 NEAR WEST SIDE 27 NEAR WEST SIDE 27 NEAR WEST SIDE 27 HUMBOLDT PARK 27 HEMBOLDT PARK 27 NEAR WEST SIDE | Unverified Unverified Verified Verified Verified Unverified Unverified Unverified Unverified Partially Verified Partially Verified Partially Verified Partially Verified Partially Verified Partially Verified Unverified Unverified Unverified Unverified Partially Verified Unverified Unverified Unverified Unverified Unverified Unverified | 8/11/2003 |
| 17-18-107-027-0000 16-11-210-000-00000 16-11-124-020-0000 16-11-131-038-0000 16-11-131-038-0000 16-11-131-030-0000 16-11-124-016-00000 16-11-103-032-00000 16-11-103-032-00000 16-11-103-032-00000 16-11-217-013-00000 16-11-217-013-00000 16-11-218-001-00000 16-11-116-022-00000 16-11-116-022-00000 16-11-1102-026-00000 17-17-102-026-00000 17-17-102-045-00000 17-17-102-045-00000 17-17-102-021-00000 17-17-102-021-00000 16-02-3329-046-00000 16-02-3329-046-00000 16-02-3330-025-00000 | 2241 W MONROE ST 2244 W ADAMS ST 641 N ST LOUIS AVE 515 N LAWNDALE AVE 430 N LAWNDALE AVE 449 N LAWNDALE AVE 525 N LAWNDALE AVE 525 N LAWNDALE AVE 525 N AVERS AVE 740 N HAMLIN AVE 3825 W CHICAGO AVE 548 N ST LOUIS AVE 545 N ST LOUIS AVE 545 N ST LOUIS AVE 546 N WHIPPLE ST 2824 W FULTON ST 175 LAFLIN ST 1426 W MONROE ST 1426 W MONROE ST 1424 W MONROE ST 195 LAFLIN ST 1835 N HAMLIN AVE 848 N RIDGEWAY AVE 848 N RIDGEWAY AVE 848 N RIDGEWAY AVE 848 N RIDGEWAY AVE | Owned by City | RM-5 RM-5 RF-3 RT-4 RT-4 RT-4 RT-4 RT-4 RT-4 RT-4 RT-4 | 27 NEAR WEST SIDE 27 NEAR WEST SIDE 27 NEAR WEST SIDE 27 NEAR WEST SIDE 27 HUMBOLDT PARK 28 HUMBOLDT PARK 29 HUMBOLDT PARK 21 EAST GARFIELD PARK 21 EAST GARFIELD PARK 21 NEAR WEST SIDE 27 HUMBOLDT PARK | Unverified Unverified Verified Verified Verified Unverified Partially Verified Partially Verified Partially Verified Unverified Unverified Unverified Unverified Unverified Unverified Unverified Unverified Unverified | 8/11/2003 |
| 17-18-107-027-0000 16-11-121-000000000000000000000000000000 | 2241 W MONROE ST 2244 W ADAMS ST 641 N ST LOUIS AVE 515 N LAWNDALE AVE 430 N LAWNDALE AVE 443 N LAWNDALE AVE 525 N LAWNDALE AVE 525 N LAWNDALE AVE 525 N LAWNDALE AVE 525 N LAWNDALE AVE 535 N AVERS AVE 744 N HAMLIN AVE 3425 W CHICAGO AVE 548 N ST LOUIS AVE 545 N ST LOUIS AVE 546 N ST LOUIS AVE 426 N WHIPPLE ST 2824 W FULTON ST 175 LAFLIN ST 1456 W MONROE ST 1424 W MONROE ST 1425 LAFLIN ST 195 LAFLIN ST 195 LAFLIN ST 1835 N HAMLIN AVE 848 N RIGGEWAY AVE 848 N RIGGEWAY AVE 842 N LAWNDALE AVE 2617 W MONROE ST | Owned by City | RM-5 RM-5 RS-3 RT-4 RT-4 RT-4 RT-4 RT-4 RT-4 RT-4 RT-4 | 27 NEAR WEST SIDE 27 NEAR WEST SIDE 27 NEAR WEST SIDE 27 HUMBOLDT PARK 27 HEAR WEST SIDE 27 NEAR STANGARD 27 NEAR S | Unverified Unverified Verified Verified Verified Unverified Partially Verified Partially Verified Partially Verified Unverified Unverified Unverified Unverified Partially Verified Partially Verified Partially Verified Partially Verified Unverified Unverified Unverified Unverified Unverified Unverified Unverified Unverified Verified | 8/11/2003 |
| 17-18-107-027-0000 16-11-121-000000000000000000000000000000 | 2241 W MONROE ST 2244 W ADAMS ST 641 N ST LOUIS AVE 515 N LAWNDALE AVE 430 N LAWNDALE AVE 443 N LAWNDALE AVE 525 N LAWNDALE AVE 525 N AVERS AVE 740 N HAMLIN AVE 3825 W CHICAGO AVE 548 N ST LOUIS AVE 545 N ST LOUIS AVE 545 N ST LOUIS AVE 546 N WHIPPLE ST 2824 W FULTON ST 175 LAFLIN ST 1456 W MONROE ST 1426 W MONROE ST 195 LAFLIN ST 835 N HAMLIN AVE 848 N RIGGEWAY AVE 848 N RIGGEWAY AVE 842 N LAWNDALE AVE 5617 W MONROE ST 195 LAFLIN ST 835 N HAMLIN AVE 848 N RIGGEWAY AVE 842 N LAWNDALE AVE 5617 W MONROE ST 195 LAFLIN ST 835 N HAMLIN AVE 848 N RIGGEWAY AVE 842 N LAWNDALE AVE 5617 W MONROE ST 1817 N ST LOUIS AVE | Owned by City | RM-5 RM-5 RF-3 RT-4 RT-4 RT-4 RT-4 RT-4 RT-4 RT-4 RT-4 | 27 NEAR WEST SIDE 27 NEAR WEST SIDE 27 NEAR WEST SIDE 27 HUMBOLDT PARK 27 NEAR WEST SIDE 28 SARFIELD PARK 27 HUMBOLDT PARK | Unverified Unverified Verified Verified Verified Unverified Unverified Unverified Unverified Unverified Unverified Unverified Unverified Partially Verified Partially Verified Partially Verified Partially Verified Unverified Unverified Unverified Unverified Unverified Partially Verified Partially Verified Partially Verified Partially Verified Unverified | 8/11/2003 |
| 17-18-107-027-000 16-11-210-006-0000 16-11-124-020-0000 16-11-131-038-0000 16-11-131-038-0000 16-11-131-033-0000 16-11-124-016-0000 16-11-103-032-0000 16-11-103-032-0000 16-11-103-032-0000 16-11-103-032-0000 16-11-116-022-0000 16-11-116-022-0000 16-11-113-036-0000 16-11-114-0000 16-12-07-025-0000 17-17-102-026-0000 17-17-102-026-0000 17-17-102-045-0000 17-17-102-045-0000 17-17-102-021-0000 16-02-329-046-0000 16-02-329-047-0000 16-02-329-047-0000 16-02-329-047-0000 16-02-329-047-0000 16-02-329-047-0000 16-02-329-047-0000 16-02-329-047-0000 16-02-329-047-0000 16-02-329-047-0000 16-02-329-047-0000 16-02-329-047-0000 16-02-421-018-0000 16-01-01-01-000000 16-01-01-01-0000000000 | 2241 W MONROE ST 2244 W ADAMS ST 641 N ST LOUIS AVE 515 N LAWNDALE AVE 430 N LAWNDALE AVE 449 N LAWNDALE AVE 525 N LAWNDALE AVE 525 N AVERS AVE 740 N HAMLIN AVE 740 N HAMLIN AVE 3825 W CHICAGO AVE 548 N ST LOUIS AVE 545 N ST LOUIS AVE 545 N ST LOUIS AVE 546 N WHIPPLE ST 2824 W FULTON ST 175 LAFLIN ST 1426 W MONROE ST 1426 W MONROE ST 1424 W MONROE ST 195 LAFLIN ST 1835 N HAMLIN AVE 848 N RIGGEWAY AVE 848 N RIGGEWAY AVE 842 N LAWNDALE AVE 2617 W MONROE ST 1917 N ST LOUIS AVE 842 N LAWNDALE AVE 8417 N ST LOUIS AVE | Owned by City | RM-5 RM-5 RM-5 RM-5 RS-3 RT-4 RT-4 RT-4 RT-4 RT-4 RT-4 RT-4 RT-4 | 27 NEAR WEST SIDE 27 NEAR WEST SIDE 27 NEAR WEST SIDE 27 HUMBOLDT PARK 27 HOMBOLDT PARK 27 NEAR WEST SIDE 27 HUMBOLDT PARK 27 HUMBOLDT PARK 27 HUMBOLDT PARK 27 HUMBOLDT PARK 28 HUMBOLDT PARK 27 HUMBOLDT PARK 28 HUMBOLDT PARK 29 HUMBOLDT PARK 29 HUMBOLDT PARK 29 HUMBOLDT PARK 21 HUMB | Unverified Unverified Verified Verified Verified Unverified Partially Verified Partially Verified Partially Verified Unverified Unverified Unverified Unverified Unverified Unverified Unverified Verified Verified Verified Verified | 8/11/2003 |
| 17-18-107-027-0000 16-11-121-000000000000000000000000000000 | 2241 W MONROE ST 2244 W ADAMS ST 641 N ST LOUIS AVE 515 N LAWNDALE AVE 430 N LAWNDALE AVE 443 N LAWNDALE AVE 525 N LAWNDALE AVE 525 N LAWNDALE AVE 525 N LAWNDALE AVE 535 N AVERS AVE 740 N HAMLIN AVE 3825 W CHICAGO AVE 548 N ST LOUIS AVE 545 N ST LOUIS AVE 546 N ST LOUIS AVE 426 N WHIPPLE ST 12824 W FULTON ST 17 S LAFLIN ST 1426 W MONROE ST 1424 W MONROE ST 1424 W MONROE ST 1425 LAFLIN ST 1835 N HAMLIN AVE 848 N RIGGEWAY AVE 842 N LAWNDALE AVE 2617 W MONROE ST 1817 N ST LOUIS AVE 2852 W VAN BUREN ST 2852 W VAN BUREN ST 2852 W VAN BUREN ST 2854 W HIFTH AVE | Owned by City | RM-5 RM-5 RF-3 RT-4 RT-4 RT-4 RT-4 RT-4 RT-4 RT-4 RT-4 | 27 NEAR WEST SIDE 27 NEAR WEST SIDE 27 NEAR WEST SIDE 27 HUMBOLDT PARK 27 HEAR WEST SIDE 27 NEAR STEID PARK 27 HUMBOLDT PARK 27 HUMBOLDT PARK 27 HUMBOLDT PARK 27 EAST GARFIELD PARK 28 EAST GARFIELD PARK 29 EAST GARFIELD PARK 21 EAST GARFIELD PA | Unverified Unverified Verified Verified Verified Unverified Partially Verified Partially Verified Unverified Unverified Unverified Unverified Unverified Unverified Partially Verified Partially Verified Partially Verified Partially Verified Unverified Verified Verified Verified | 8/11/2003 |
| 17-18-107-027-0000 16-11-210-000-00000 16-11-124-020-0000 16-11-131-038-0000 16-11-131-033-0000 16-11-124-016-0000 16-11-124-016-0000 16-11-103-032-0000 16-11-103-032-0000 16-11-103-032-0000 16-11-103-005-0000 16-11-103-005-0000 16-11-116-022-0000 16-11-116-022-0000 16-11-116-022-0000 16-11-116-022-0000 17-17-102-026-0000 17-17-102-045-0000 17-17-102-045-0000 17-17-102-045-0000 17-17-102-045-0000 17-17-102-045-0000 17-17-102-045-0000 16-02-329-047-0000 16-02-329-047-0000 16-02-329-047-0000 16-13-123-025-0000 16-13-123-025-0000 16-13-123-025-0000 16-13-123-027-0000 16-13-123-027-0000 16-13-123-027-0000 16-13-123-027-0000 16-13-106-003-00000 17-07-327-010-00000 | 2241 W MONROE ST 2244 W ADAMS ST 641 N ST LOUIS AVE 515 N LAWNDALE AVE 430 N LAWNDALE AVE 443 N LAWNDALE AVE 525 N LAWNDALE AVE 525 N LAWNDALE AVE 535 N AVERS AVE 740 N HAMLIN AVE 3825 W CHICAGO AVE 548 N ST LOUIS AVE 545 N ST LOUIS AVE 545 N ST LOUIS AVE 546 N WHIPPLE ST 2824 W FULTON ST 175 LAFLIN ST 1456 W MONROE ST 1426 W MONROE ST 1426 W MONROE ST 195 LAFLIN ST 835 N HAMLIN AVE 842 N LAWNDALE AVE 842 N LAWNDALE AVE 842 N LAWNDALE AVE 841 N ST LOUIS AVE 842 N LAWNDALE AVE 843 N RIOGEWAY AVE 844 N RIOGEWAY AVE 842 N LAWNDALE AVE 2852 W VAN BUREN ST 2841 W FIFTH AVE 2811 W FIFTH AVE | Owned by City | RM-5 RM-5 RF-3 RT-4 RT-4 RT-4 RT-4 RT-4 RT-4 RT-4 RT-4 | 27 NEAR WEST SIDE 27 NEAR WEST SIDE 27 NEAR WEST SIDE 27 NEAR WEST SIDE 27 HUMBOLDT PARK 28 HUMBOLDT PARK 29 HUMBOLDT PARK 20 HUMBOLDT PARK 21 HUMBOLDT PARK 21 NEAR WEST SIDE 21 NEAR WEST SIDE 27 NEAR WEST SIDE 27 NEAR WEST SIDE 27 HEAR WEST SIDE 27 HUMBOLDT PARK 27 HAST GARFIELD PARK 27 EAST GARFIELD PARK 28 EAST GAR | Unverified Unverified Verified Verified Verified Unverified Verified Partially Verified Partially Verified Verified Unverified Unverified Unverified Unverified Unverified Verified Verified Verified Verified Verified Verified | 8/11/2003 |
| 17-18-107-027-0000 16-11-121-000000000000000000000000000000 | 2241 W MONROE ST 2244 W ADAMS ST 641 N ST LOUIS AVE 515 N LAWNDALE AVE 430 N LAWNDALE AVE 443 N LAWNDALE AVE 525 N LAWNDALE AVE 525 N LAWNDALE AVE 525 N AVERS AVE 740 N HAMLIN AVE 3825 W CHICAGO AVE 548 N ST LOUIS AVE 545 N ST LOUIS AVE 545 N ST LOUIS AVE 546 N WHIPPLE ST 2824 W FULTON ST 175 LAFLIN ST 1426 W MONROE ST 1426 W MONROE ST 1424 W MONROE ST 195 LAFLIN ST 1835 N HAMLIN AVE 848 N RIGGEWAY AVE 848 N RIGGEWAY AVE 841 N ST LOUIS AVE 852 W VAN BUREN ST 2841 W GUTTON ST 195 LAFLIN ST 195 LAFLIN ST 105 LAFLIN S | Owned by City | RM-5 RM-5 RM-5 RM-5 RF-3 RT-4 RT-4 RT-4 RT-4 RT-4 RT-4 RT-4 RT-4 | 27 NEAR WEST SIDE 27 NEAR WEST SIDE 27 NEAR WEST SIDE 27 NEAR WEST SIDE 27 HUMBOLDT PARK 27 NEAR WEST SIDE 27 HUMBOLDT PARK 27 HUMBOLDT PARK 28 HUMBOLDT PARK 29 HUMBOLDT PARK 27 HUMBOLDT PARK 28 HUMBOLDT PARK 29 HUMBOLDT PARK 21 HUMBOLDT PARK 27 HUMBOLDT PARK 28 HUMBOLDT PARK 29 HUMBOLDT PARK 21 HUMBOLDT PARK 21 HUMBOLDT PARK 22 FAST GARFIELD PARK 23 FAST GARFIELD PARK 24 FAST GARFIELD PARK 25 FAST GARFIELD PARK 26 FAST GARFIELD PARK 27 FAST GARFIELD PARK 28 FAST GARFIELD PARK 27 FAST GARFIELD PARK 28 FAST GARFIELD PARK 29 FAST GARFIELD PARK 21 FAST GARFIELD PARK 21 FAST GARFIELD PARK 22 FAST GARFIELD PARK 23 FAST GARFIELD PARK 24 FAST GARFIELD PARK 25 FAST GARFIELD PARK 26 FAST GARFIELD PARK 27 FAST GARFIELD PARK 28 FAST GARFIELD PARK 29 FAST GARFIELD PARK 21 FAST GARFIELD PARK 22 FAST GARFIELD PARK 23 FAST GARFIELD PARK 24 FAST GARFIELD PARK 25 FAST GARFIELD PARK 26 FAST GARFIELD PARK 27 FAST GARFIELD PARK 27 FAST GARFIELD PARK 28 FAST GARFIELD PARK 29 FAST GARFIELD PARK 21 FAST | Unverified Unverified Verified Verified Verified Unverified Partially Verified Unverified Unverified Unverified Unverified Unverified Verified | 8/11/2003 |
| 17-18-107-027-0000 16-11-121-000000000000000000000000000000 | 2241 W MONROE ST 2244 W ADAMS ST 641 N ST LOUIS AVE 515 N LAWNDALE AVE 430 N LAWNDALE AVE 443 N LAWNDALE AVE 525 N LAWNDALE AVE 525 N LAWNDALE AVE 525 N LAWNDALE AVE 535 N AVERS AVE 740 N HAMLIN AVE 740 N HAMLIN AVE 545 N ST LOUIS AVE 545 N ST LOUIS AVE 546 N ST LOUIS AVE 546 N ST LOUIS AVE 547 N ST LOUIS AVE 558 W MONROE ST 17 S LAFLIN ST 1456 W MONROE ST 1424 W MONROE ST 1424 W MONROE ST 19 S LAFLIN ST 19 | Owned by City | RM-5 RM-5 RM-5 RM-5 RF-3 RT-4 RT-4 RT-4 RT-4 RT-4 RT-4 RT-4 RT-4 | 27 NEAR WEST SIDE 27 NEAR WEST SIDE 27 NEAR WEST SIDE 27 HUMBOLDT PARK 27 HEAR WEST SIDE 27 NEAR WEST SIDE 28 THUMBOLDT PARK 27 HUMBOLDT PARK 27 HUMBOLDT PARK 27 HUMBOLDT PARK 27 NEAR WEST SIDE 28 AST GARFIELD PARK 27 NEAR WEST GARFIELD PARK 28 AST GARFIELD PARK 29 AST GARFIELD PARK 21 AST GARFIELD PARK 22 AST GARFIELD PARK 23 AST GARFIELD PARK 24 AST GARFIELD PARK 25 AST GARFIELD PARK 26 AST GARFIELD PARK 27 AST GARFIELD PARK 27 AST GARFIELD PARK 27 AST GARFIELD PARK 27 AST GARFIELD PARK 28 AST GARFIELD PARK 29 AST GARFIELD PARK 21 AST GARFIELD PA | Unverified Unverified Verified Verified Verified Unverified Partially Verified Partially Verified Unverified Unverified Unverified Unverified Unverified Unverified Partially Verified Partially Verified Partially Verified Unverified Unverified Unverified Unverified Unverified Unverified Unverified Unverified Verified Verified Verified Verified Verified Verified Verified Verified Verified | 8/11/2003 |
| 17-18-107-027-0000 16-11-121-000000000000000000000000000000 | 2241 W MONROE ST 2244 W ADAMS ST 641 N ST LOUIS AVE 515 N LAWNDALE AVE 430 N LAWNDALE AVE 440 N LAWNDALE AVE 525 N LAWNDALE AVE 525 N LAWNDALE AVE 535 N AVERS AVE 740 N HAMLIN AVE 3825 W CHICAGO AVE 548 N ST LOUIS AVE 545 N ST LOUIS AVE 545 N ST LOUIS AVE 546 N WHIPPLE ST 2824 W FULTON ST 1456 W MONROE ST 1426 W MONROE ST 1426 W MONROE ST 195 LAFLIN ST 2827 W MONROE ST 195 LAFLIN ST 2828 W NAN ROBER ST 2828 W LAWNDALE AVE 2817 N ST LOUIS AVE 2829 W VAN BUREN ST 2841 W FIFTH AVE 2019 W WASHINGTON BLVD 2955 W JACKSON BLVD 2830 W WILCOX ST 2740 W MONROE ST | Owned by City | RM-5 RM-5 RM-5 RM-5 RS-3 RT-4 RT-4 RT-4 RT-4 RT-4 RT-4 RT-4 RT-4 | 27 NEAR WEST SIDE 27 NEAR WEST SIDE 27 NEAR WEST SIDE 27 NEAR WEST SIDE 27 HUMBOLDT PARK 28 HUMBOLDT PARK 29 HUMBOLDT PARK 20 NEAR WEST SIDE 20 NEAR WEST SIDE 21 NEAR WEST SIDE 27 HUMBOLDT PARK 27 HUMBOLDT PARK 27 HUMBOLDT PARK 27 HUMBOLDT PARK 28 HUMBOLDT PARK 29 HUMBOLDT PARK 21 HUMBOLDT PARK 21 HUMBOLDT PARK 22 HUMBOLDT PARK 23 HUMBOLDT PARK 24 HUMBOLDT PARK 26 HUMBOLDT PARK 27 HUMBOLDT PARK 28 HUMBOLDT PARK 29 HUMBOLDT PARK 21 HUMBOLDT PARK 21 HUMBOLDT PARK 22 HAST GARFIELD PARK 23 HAST GARFIELD PARK 24 HUMBOLDT PARK 25 HAST GARFIELD PARK 26 HAST GARFIELD PARK 27 HAST GARFIELD PARK 28 HAST GARFIELD PARK 29 HAST GARFIELD PARK 21 HAST GARFIELD PARK 21 HAST GARFIELD PARK 21 HAST GARFIELD PARK 21 HAST GARFIELD PARK 22 HAST GARFIELD PARK 23 HAST GARFIELD PARK 24 HAST GARFIELD PARK 25 HAST GARFIELD PARK 26 HAST GARFIELD PARK 27 HAST GARFIELD PARK 28 HAST GARFIELD PARK 29 HAST GARFIELD PARK 21 HAST GARFIELD PARK 22 HAST GARFIELD PARK 23 HAST GARFIELD PARK 24 HAST GARFIELD PARK 25 HAST GARFIELD PARK 26 HAST GARFIELD PARK 27 HAST GARFIELD PARK 28 HAST GARFIELD PARK 29 HAST GARFIELD PARK 21 HAST GARFIELD PARK | Unverified Unverified Verified Verified Verified Verified Unverified Verified Partially Verified Partially Verified Partially Verified Verified Unverified Unverified Unverified Verified | 8/11/2003 |
| 17-18-107-027-0000 16-11-121-000000000000000000000000000000 | 2241 W MONROE ST 2244 W ADAMS ST 641 N ST LOUIS AVE 515 N LAWNDALE AVE 430 N LAWNDALE AVE 443 N LAWNDALE AVE 525 N LAWNDALE AVE 525 N LAWNDALE AVE 525 N LAWNDALE AVE 535 N AVERS AVE 740 N HAMLIN AVE 740 N HAMLIN AVE 545 N ST LOUIS AVE 545 N ST LOUIS AVE 546 N ST LOUIS AVE 546 N ST LOUIS AVE 547 N ST LOUIS AVE 548 N ST LOUIS AVE 548 N ST LOUIS AVE 549 N ST LOUIS AVE 549 N ST LOUIS AVE 5410 N ST 17 S LAFLIN ST 1456 W MONROE ST 1424 W MONROE ST 1424 W MONROE ST 1424 W MONROE ST 19 S LAFLIN ST 19 S L | Owned by City | RM-5 RM-5 RM-5 RM-5 RF-3 RT-4 RT-4 RT-4 RT-4 RT-4 RT-4 RT-4 RT-4 | 27 NEAR WEST SIDE 27 NEAR WEST SIDE 27 NEAR WEST SIDE 27 HUMBOLDT PARK 27 HEAR WEST SIDE 27 NEAR WEST SIDE 28 THUMBOLDT PARK 27 HUMBOLDT PARK 27 HUMBOLDT PARK 27 HUMBOLDT PARK 27 NEAR WEST SIDE 28 AST GARFIELD PARK 27 NEAR WEST GARFIELD PARK 28 AST GARFIELD PARK 29 AST GARFIELD PARK 21 AST GARFIELD PARK 22 AST GARFIELD PARK 23 AST GARFIELD PARK 24 AST GARFIELD PARK 25 AST GARFIELD PARK 26 AST GARFIELD PARK 27 AST GARFIELD PARK 27 AST GARFIELD PARK 27 AST GARFIELD PARK 27 AST GARFIELD PARK 28 AST GARFIELD PARK 29 AST GARFIELD PARK 21 AST GARFIELD PA | Unverified Unverified Verified Verified Verified Unverified Partially Verified Partially Verified Unverified Unverified Unverified Unverified Unverified Unverified Partially Verified Partially Verified Partially Verified Unverified Unverified Unverified Unverified Unverified Unverified Unverified Unverified Verified Verified Verified Verified Verified Verified Verified Verified Verified | 8/11/2003 |

| 16-13-103-013-0000 | 2911 W MADISON ST | Owned by City - | C1-2 | 27 EAST GARFIELD PARK | Unverified - | - |
|--------------------------------------------------------------------------------------------------------------------------------------------------------------------------------------------------------------------------------------------------------------------------------------------------------------------------------------------------------------------------------------------------------------------------------------------------------------------------------------------------------------------------------------------------------------------------------------------------------------------------------------------------------------------------------------------------------------------------------------------------------------------------------------------------------------------|----------------------------------------------------------------------------------------------------------------------------------------------------------------------------------------------------------------------------------------------------------------------------------------------------------------------------------------------------------------------------------------------------------------------------------------------------------------------------------|---------------------------------------------------------------------------------------------------------------------------------------------------------------------------------------------------------------------------------------------------------------------------------------------------------------------------------------------------------------------------------------------------------------------------------------------------------------------------------------------------------------------------------------------------------------------------------------------------------------------------------------------------------------------------------------------------------------|--------------------------------------------------------------------------------------------------------------------------------------------------------------------------------------------------------------------------------------------------------------------------------------------------------------------------------------------------------------------------------------------------------------------------------------------------------------------------------------------------------------------------------------------------------------------------------------------------------------------------------------------------------------------------------------------------------------------------------------------------------------------------------------------------------------------------------------------------------------------------------------------------------------------------------------------------------------------------------------------------------------------------------------------------------------------------------------------------------------------------------------------------------------------------------------------------------------------------------------------------------------------------------------------------------------|---------------------------------------------------------------------------------------------------------------------------------------------------------------------------------------------------------------------------------------------------------------------------------------------------------------------------------------------------------------------------------------------------------------------------------------------------------------------------------------------------------------------------------------------------------------------------------------------------------------------------------------------------------------------------------------------------------------------------------------------------------------------------------------------------------------------------------------------------------------------------------------------------------------------------------|--------------------------------------------------------------------------------------------------------------------------------------------------------------------------------------------------------------------------------------------------------------------------------------------------------------------------------------------------------------------------------------------------------------------------------------------------------------------------------------------------------------------------------------------------------------------------------------------------------------------------------------------------------------------------------------------------------------------------------------------------------------------------------------------------------------------------------------------------------------------------------------------------------------------------------------------------------------------------------------------------------------------------------------------------------------------------------------------------------------------------------------------------------------------------------------------------------------------------------------------------------------------------------------------------------------------------------------------------------------------------------------------------------------------------------------------------------------------------------------------------------------------------------------------------------------------------------------------------------------------------------------------------------------------------------------------------------------------------------------------------------------------------------------------------------------------------------------------------------------------------------------------------------------------------------------------------------------------------------------------------------------------------------------------------------------------------------------------------------------------------------|----------------------------------------------------------------------------------------------------------------------|
| 16-13-202-008-0000 | 2537 W MADISON ST | Owned by City - | C1-2 | 27 NEAR WEST SIDE | Unverified - | - |
| 6-12-322-003-0000 | 2851 W LAKE ST | Owned by City - | M1-2 | 27 EAST GARFIELD PARK | Unverified - | - |
| 6-12-427-055-0000 | 20 N CAMPBELL AVE | Owned by City - | M1-1 | 27 NEAR WEST SIDE | Unverified - | = |
| 5-13-106-011-0000 | 2819 W FIFTH AVE | Owned by City - | C1-2 | 27 EAST GARFIELD PARK | Unverified - | - |
| 5-13-205-040-0000 | 2611 W MONROE ST | Owned by City - | M1-2 | 27 EAST GARFIELD PARK | Unverified - | - |
| 5-12-428-024-0000 | 2426 W MADISON ST | Owned by City - | B3-3 | 27 NEAR WEST SIDE | Unverified - | - |
| 5-13-209-048-0000 | 2617 W WILCOX ST | Owned by City - | PD 843 | 27 EAST GARFIELD PARK | Unverified - | - |
| 5-12-312-017-0000 | 3128 W LAKE ST 953 N DRAKE AVE | Owned by City - | M1-3 | 27 EAST GARFIELD PARK 27 HUMBOLDT PARK | Unverified - | 0/12/2016 |
| 6-02-416-002-0000 6-12-416-018-0000 | 2519 W LAKE ST | Owned by City - Owned by City - | RS-3 PMD 4 | 27 NEAR WEST SIDE | Verified Unverified - | 9/13/2016 - |
| 6-12-329-040-0000 | 3014 W MADISON ST | Owned by City - | B3-2 | 27 EAST GARFIELD PARK | Unverified - | - |
| 6-12-331-034-0000 | 2832 W MADISON ST | Owned by City - | C1-2 | 27 EAST GARFIELD PARK | Unverified - | _ |
| 6-02-427-024-0000 | 838 N CHRISTIANA AVE | Owned by City - | RS-3 | 27 HUMBOLDT PARK | Verified | 9/26/1978 - |
| 7-05-412-035-0000 | 934 N ELSTON AVE | Owned by City - | M3-3 | 27 WEST TOWN | Partially Verified - | - |
| 6-12-427-063-0000 | 2547 W WARREN BLVD | Owned by City - | RT-4 | 27 NEAR WEST SIDE | Unverified - | - |
| 6-12-308-058-0000 | 3101 W FULTON BLVD | Owned by City - | POS-2 | 27 EAST GARFIELD PARK | Partially Verified | 8/10/1970 - |
| 6-02-420-032-0000 | 824 N ST LOUIS AVE | Owned by City - | RS-3 | 27 HUMBOLDT PARK | Unverified - | - |
| 7-04-420-011-0000 | 318 W OAK ST | Owned by City - | B3-3 | 27 NEAR NORTH SIDE | Partially Verified - | - |
| 6-13-121-004-0000 | 2949 W JACKSON BLVD | Owned by City - | RT-4 | 27 EAST GARFIELD PARK | Unverified - | - |
| 6-02-419-016-0000 | 856 N DRAKE AVE | Owned by City - | RS-3 | 27 HUMBOLDT PARK | Unverified - | - |
| 5-12-415-031-0000 | 2659 W LAKE ST | Owned by City - | M1-2 | 27 EAST GARFIELD PARK | Partially Verified | 4/27/1973 - |
| 5-13-223-020-0000 | 2758 W VAN BUREN ST | Owned by City - | C1-3 | 27 EAST GARFIELD PARK | Partially Verified | 2/24/1976 - |
| 7-04-420-023-0000 | 314 W OAK ST | Owned by City - | PD 477 | 27 NEAR NORTH SIDE | Partially Verified - | - |
| 5-02-402-020-0000 | 3524 W THOMAS ST | Owned by City - | POS-2 | 27 HUMBOLDT PARK | Unverified - | - |
| 7-05-412-004-0000 | 959 N RACINE AVE | Owned by City - | RT-4 | 27 WEST TOWN | Partially Verified - | - |
| 6-02-313-044-0000 6-12-427-042-0000 | 1002 N RIDGEWAY AVE 2512 W MADISON ST | Owned by City - Owned by City - | B1-2 C2-2 | 27 HUMBOLDT PARK 27 NEAR WEST SIDE | Unverified - Partially Verified | 8/4/1971 - |
| 5-12-312-012-0000 5-12-312-012-0000 | 3152 W LAKE ST | Owned by City - | C1-3 | 27 EAST GARFIELD PARK | Partially Verified | 5/10/1972 - |
| 6-13-208-004-0000 | 2751 W WILCOX ST | Owned by City - | RT-4 | 27 EAST GARFIELD PARK | Partially Verified | 6/12/1980 - |
| 6-13-204-045-0000 | 2752 W WILCOX ST | Owned by City - | RT-4 | 27 EAST GARFIELD PARK | Partially Verified | 6/13/1972 - |
| 5-12-427-043-0000 | 2510 W MADISON ST | Owned by City - | C2-2 | 27 NEAR WEST SIDE | Partially Verified | 6/23/1969 - |
| i-13-104-007-0000 | 2953 W MONROE ST | Owned by City - | RT-4 | 27 EAST GARFIELD PARK | Unverified - | -, -/==== |
| 5-12-427-026-0000 | 2507 W WARREN BLVD | Owned by City - | M1-1 | 27 NEAR WEST SIDE | Partially Verified | 12/11/1986 - |
| 5-12-322-001-0000 | 2857 W LAKE ST | Owned by City - | M1-2 | 27 EAST GARFIELD PARK | Unverified - | |
| 6-13-108-014-0000 | 2933 W FIFTH AVE | Owned by City - | C1-2 | 27 EAST GARFIELD PARK | Partially Verified | 9/25/1974 - |
| 7-07-327-023-0000 | 2046 W WARREN BLVD | Owned by City - | C1-3 | 27 NEAR WEST SIDE | Unverified - | |
| 5-13-108-021-0000 | 2911 W MONROE ST | Owned by City - | RT-4 | 27 EAST GARFIELD PARK | Partially Verified | 3/28/1973 - |
| 5-12-306-020-0000 | 324 N FRANCISCO AVE | Owned by City - | PMD 4 | 27 EAST GARFIELD PARK | Partially Verified | 7/29/1971 - |
| 5-13-223-021-0000 | 2754 W VAN BUREN ST | Owned by City - | C1-3 | 27 EAST GARFIELD PARK | Unverified - | - |
| 5-12-419-017-0000 | 2541 W MAYPOLE AVE | Owned by City - | M1-2 | 27 NEAR WEST SIDE | Partially Verified | 3/20/1973 - |
| 5-12-427-044-0000 | 2508 W MADISON ST | Owned by City - | C2-2 | 27 NEAR WEST SIDE | Partially Verified | 9/19/1972 - |
| 5-02-330-030-0000 | 830 N LAWNDALE AVE | Owned by City - | RS-3 | 27 HUMBOLDT PARK | Unverified - | = |
| 7-07-326-005-0000 | 2135 W WASHINGTON BLVD | Owned by City - | RT-4 | 27 NEAR WEST SIDE | Partially Verified - | - |
| 5-02-316-001-0000 | 1059 N MONTICELLO AVE | Owned by City - | RS-3 | 27 HUMBOLDT PARK | Unverified - | - |
| 5-13-223-023-0000 | 2750 W VAN BUREN ST | Owned by City - | C1-3 | 27 EAST GARFIELD PARK | Unverified - | - |
| 5-13-223-022-0000 | 2752 W VAN BUREN ST | Owned by City - | C1-3 | 27 EAST GARFIELD PARK | Unverified - | - |
| 7-04-420-009-0000 | 325 W WENDELL ST | Owned by City - | B3-2 | 27 NEAR NORTH SIDE | Partially Verified - | - |
| 5-12-316-011-0000 | 209 N MOZART ST | Owned by City - | M1-2 | 27 EAST GARFIELD PARK | Unverified - | 2/4/4075 |
| 6-13-108-005-0000 6-12-314-042-0000 | 2957 W FIFTH AVE 216 N FRANCISCO AVE | Owned by City - Owned by City - | C1-2 M1-2 | 27 EAST GARFIELD PARK 27 EAST GARFIELD PARK | Partially Verified Partially Verified | 2/4/1975 - |
| 7-18-110-019-0000 | 120 S HOYNE AVE | Owned by City - | POS-2 | 27 NEAR WEST SIDE | Unverified - | 9/2/1986 - |
| 5-12-427-025-0000 | 2509 W WARREN BLVD | Owned by City - | M1-1 | 27 NEAR WEST SIDE | Partially Verified | 11/5/1973 - |
| 5-11-207-025-0000 | 3250 W CHICAGO AVE | Owned by City - | PD 407 | 27 HUMBOLDT PARK | Partially Verified | 6/30/1931 - |
| 5-13-103-020-0000 | 2952 W MONROE ST | Owned by City - | RT-4 | 27 EAST GARFIELD PARK | Unverified - | 0/30/1331 |
| 5-02-306-013-0000 | 1125 N LAWNDALE AVE | Owned by City - | RS-3 | 27 HUMBOLDT PARK | Unverified - | _ |
| 5-12-311-038-0000 | 253 N FRANCISCO AVE | Owned by City - | RT-4 | 27 EAST GARFIELD PARK | Partially Verified | 1/30/1980 - |
| 5-13-223-029-0000 | 2734 W VAN BUREN ST | Owned by City - | M1-3 | 27 EAST GARFIELD PARK | Partially Verified | 10/18/1979 - |
| 7-07-435-003-0000 | 1641 W WARREN BLVD | Owned by City - | RT-4 | 27 NEAR WEST SIDE | Unverified - | |
| 5-12-314-026-0000 | 217 N SACRAMENTO BLVD | Owned by City - | M1-2 | 27 EAST GARFIELD PARK | Unverified - | - |
| 5-12-427-018-0000 | 2525 W WARREN BLVD | Owned by City - | RT-4 | 27 NEAR WEST SIDE | Partially Verified | 11/14/1989 - |
| 7-18-114-017-0000 | 212 S BELL AVE | Owned by City - | RM-5 | 27 NEAR WEST SIDE | Partially Verified - | - |
| '-07-434-020-0000 | 1710 W MADISON ST | Owned by City - | C1-3 | 27 NEAR WEST SIDE | Partially Verified - | - |
| 5-13-123-017-0000 | 329 S FRANCISCO AVE | Owned by City - | RT-4 | 27 EAST GARFIELD PARK | Partially Verified | 8/6/1980 - |
| 7-07-409-041-0000 | 1810 W WALNUT ST | Owned by City - | PMD 4 | 27 NEAR WEST SIDE | Partially Verified - | - |
| 7-07-409-031-0000 | 1836 W WALNUT ST | Owned by City - | PMD 4 | 27 NEAR WEST SIDE | Partially Verified - | = |
| -13-108-009-0000 | 2947 W FIFTH AVE | Owned by City - | C1-2 | 27 EAST GARFIELD PARK | Unverified - | Ē |
| 7-04-310-025-0000 | 1106 N LARRABEE ST | Owned by City - | C1-2 | 27 NEAR NORTH SIDE | Unverified - | = |
| 7-07-327-022-0000 | 2048 W WARREN BLVD | Owned by City - | C1-3 | 27 NEAR WEST SIDE | Unverified - | - |
| 5-13-216-027-0000 | 317 S CALIFORNIA AVE | Owned by City - | B3-2 | 27 EAST GARFIELD PARK | Partially Verified | 9/26/1973 - |
| 7-18-102-053-0000 | 2128 W MONROE ST | Owned by City - | RM-5 | 27 NEAR WEST SIDE | Partially Verified - | - |
| 5-13-105-005-0000 | 2843 W MADISON ST | Owned by City - | C1-2 | 27 EAST GARFIELD PARK | Partially Verified | 10/12/1982 - |
| 05 443 005 0000 | | Owned by City - | RT-4 | 27 WEST TOWN | Partially Verified - | = |
| | 957 N RACINE AVE | | | 27 NEAD MODELL CIDE | | - |
| -04-420-010-0000 | 325 W WENDELL ST | Owned by City - | B3-2 RT-4 | 27 NEAR NORTH SIDE | Partially Verified - | |
| -04-420-010-0000 -13-108-043-0000 | 325 W WENDELL ST 2912 W WILCOX ST | Owned by City - Owned by City - | RT-4 | 27 EAST GARFIELD PARK | Unverified - | - 5/19/1077 |
| -04-420-010-0000 i-13-108-043-0000 i-13-116-030-0000 | 325 W WENDELL ST 2912 W WILCOX ST 2938 W JACKSON BLVD | Owned by City - Owned by City - Owned by City - | RT-4 RT-4 | 27 EAST GARFIELD PARK 27 EAST GARFIELD PARK | Unverified - Partially Verified | 5/18/1977 - - |
| -04-420-010-0000 -13-108-043-0000 -13-116-030-0000 -02-330-029-0000 | 325 W WENDELL ST 2912 W WILCOX ST 2938 W JACKSON BLVD 832 N LAWNDALE AVE | Owned by City - Owned by City - Owned by City - Owned by City - | RT-4 RT-4 RS-3 | 27 EAST GARFIELD PARK 27 EAST GARFIELD PARK 27 HUMBOLDT PARK | Unverified - Partially Verified Unverified - | 5/18/1977 - - |
| 7-04-420-010-0000 5-13-108-043-0000 5-13-116-030-0000 5-02-330-029-0000 7-17-102-040-0000 | 325 W WENDELL ST 2912 W WILCOX ST 2938 W JACKSON BLVD 832 N LAWNDALE AVE 1414 W MONROE ST | Owned by City - | RT-4 RT-4 RS-3 RM-5 | 27 EAST GARFIELD PARK 27 EAST GARFIELD PARK 27 HUMBOLDT PARK 27 NEAR WEST SIDE | Unverified - Partially Verified Unverified - Partially Verified - | - |
| 7-04-420-010-0000 5-13-108-043-0000 5-13-116-030-0000 5-02-330-029-0000 7-17-102-040-0000 5-13-109-046-0000 | 325 W WENDELL ST 2912 W WILCOX ST 2938 W JACKSON BLVD 832 N LAWNDALE AVE 1414 W MONROE ST 2813 W MONROE ST | Owned by City - | RT-4 RT-4 RS-3 RM-5 RT-4 | 27 EAST GARFIELD PARK 27 EAST GARFIELD PARK 27 HUMBOLDT PARK 27 NEAR WEST SIDE 27 EAST GARFIELD PARK | Unverified - Partially Verified Unverified - Partially Verified - Partially Verified | - - 3/11/1965 - |
| 7-04-420-010-0000 5-13-108-043-0000 5-13-116-030-0000 5-02-330-029-0000 7-17-102-040-0000 5-13-109-046-0000 7-09-107-004-0000 | 325 W WENDELL ST 2912 W WILCOX ST 2938 W JACKSON BLVD 832 N LAWNDALE AVE 1414 W MONROE ST 2813 W MONROE ST 468 N JEFFERSON ST | Owned by City - | RT-4 RT-4 RS-3 RM-5 RT-4 DS-5 | 27 EAST GARFIELD PARK 27 EAST GARFIELD PARK 27 HUMBOLDT PARK 27 NEAR WEST SIDE 27 EAST GARFIELD PARK 27 WEST TOWN | Unverified - Partially Verified - Unverified - Partially Verified - Partially Verified Partially Verified | 3/11/1965 - 7/9/2018 - |
| -04-420-010-0000 -13-108-043-0000 -13-116-030-0000 -02-330-029-0000 -17-102-040-0000 -13-109-046-0000 -12-419-009-0000 | 325 W WENDELL ST 2912 W WILCOX ST 2938 W JACKSON BLVD 832 N LAWNDALE AVE 1414 W MONROE ST 2813 W MONROE ST 468 N JEFFERSON ST 2559 W MAYPOLE AVE | Owned by City | RT-4 RT-4 RS-3 RM-5 RT-4 DS-5 M1-1 | 27 EAST GARFIELD PARK 27 EAST GARFIELD PARK 27 HUMBOLDT PARK 27 NEAR WEST SIDE 27 EAST GARFIELD PARK 27 WEST TOWN 27 NEAR WEST SIDE | Unverified - Partially Verified - Unverified - Partially Verified - Partially Verified Partially Verified Partially Verified | - - 3/11/1965 - |
| -04-420-010-0000 -13-108-043-0000 -13-116-030-0000 -02-330-029-0000 -17-102-040-0000 -13-109-046-0000 -09-107-004-0000 -12-419-009-0000 -12-419-056-0000 | 325 W WENDELL ST 2912 W WILCOX ST 2938 W JACKSON BLVD 832 N LAWNDALE AVE 1414 W MONROE ST 2813 W MONROE ST 468 N JEFFERSON ST 2559 W MAYPOLE AVE 18 N CAMPBELL AVE | Owned by City - | RT-4 RT-4 RS-3 RM-5 RT-4 DS-5 M1-1 M1-1 | 27 EAST GARFIELD PARK 27 EAST GARFIELD PARK 27 HUMBOLDT PARK 27 NEAR WEST SIDE 27 EAST GARFIELD PARK 27 WEST TOWN | Unverified - Partially Verified - Unverified - Partially Verified - Partially Verified Partially Verified Partially Verified Unverified - | 3/11/1965 - 7/9/2018 - |
| -04-420-010-0000 -13-108-043-0000 -13-116-030-0000 -02-330-029-0000 -17-102-040-0000 -13-109-046-0000 -09-107-004-0000 -12-419-009-0000 -12-425-0000 -02-423-021-0000 | 325 W WENDELL ST 2912 W WILCOX ST 2938 W JACKSON BLVD 832 N LAWNDALE AVE 1414 W MONROE ST 2813 W MONROE ST 468 N JEFFERSON ST 2559 W MAYPOLE AVE | Owned by City | RT-4 RT-4 RS-3 RM-5 RT-4 DS-5 M1-1 | 27 EAST GARFIELD PARK 27 EAST GARFIELD PARK 27 HUMBOLDT PARK 27 NEAR WEST SIDE 27 EAST GARFIELD PARK 27 WEST TOWN 27 NEAR WEST SIDE 27 NEAR WEST SIDE 27 NEAR WEST SIDE | Unverified - Partially Verified - Partially Verified - Partially Verified - Partially Verified Partially Verified Partially Verified Partially Verified Unverified - Partially Verified - | 3/11/1965 - 7/9/2018 - |
| -04-420-010-0000 -13-108-043-0000 -13-108-043-0000 -12-13-116-030-0000 -02-330-029-0000 -17-102-040-0000 -13-109-046-0000 -09-107-004-0000 -12-419-009-0000 -12-419-009-0000 -12-423-021-0000 -12-312-010-0000 | 325 W WENDELL ST 2912 W WILCOX ST 2938 W JACKSON BLVD 832 N LAWNDALE AVE 1414 W MONROE ST 2813 W MONROE ST 468 N JEFFERSON ST 2559 W MAYPOLE AVE 18 N CAMPBELL AVE 943 N HOMAN AVE | Owned by City - | RT-4 RT-4 RS-3 RM-5 RT-4 DS-5 M1-1 M1-1 RS-3 | 27 EAST GARFIELD PARK 27 EAST GARFIELD PARK 27 HUMBOLDT PARK 27 NEAR WEST SIDE 27 EAST GARFIELD PARK 27 WEST TOWN 27 NEAR WEST SIDE 27 HUMBOLDT PARK | Unverified - Partially Verified - Unverified - Partially Verified - Partially Verified Partially Verified Partially Verified Unverified - | 3/11/1965 - 7/9/2018 - 5/16/1966 - |
| -04-420-010-000 -13-108-043-000 -13-116-030-0000 -02-330-029-0000 -13-109-046-0000 -09-107-004-0000 -12-419-009-0000 -12-427-056-0000 -02-423-021-0000 -12-312-010-0000 -12-427-045-0000 | 325 W WENDELL ST 2912 W WILCOX ST 2938 W JACKSON BLVD 832 N LAWNDALE AVE 1414 W MONROE ST 2813 W MONROE ST 468 N JEFFERSON ST 2559 W MAYPOLE AVE 18 N CAMPBELL AVE 943 N HOMAN AVE 3148 W LAKE ST | Owned by City | RT-4 RT-4 RS-3 RM-5 RT-4 DS-5 M1-1 M1-1 RS-3 M1-3 | 27 EAST GARFIELD PARK 27 EAST GARFIELD PARK 27 HUMBOLDT PARK 27 NEAR WEST SIDE 27 EAST GARFIELD PARK 27 WEST TOWN 27 NEAR WEST SIDE 27 NEAR WEST SIDE 27 HEAR WEST SIDE 27 HEAR WEST SIDE 27 HEAR WEST SIDE 27 HUMBOLDT PARK 27 EAST GARFIELD PARK | Unverified - Partially Verified - Unverified - Partially Verified - Partially Verified Partially Verified Partially Verified Unverified - Partially Verified - Partially Verified - Partially Verified - | 3/11/1965 - 7/9/2018 - 5/16/1966 - - 2/27/1980 - |
| -04-420-010-0000 -13-116-030-0000 -13-116-030-0000 -02-330-029-0000 -17-102-040-0000 -13-13-109-046-0000 -09-107-004-0000 -12-419-009-0000 -12-419-009-0000 -12-423-021-0000 -12-312-010-0000 -12-312-010-0000 -12-312-010-0000 -13-312-010-0000 -13-310-013-0000 | 325 W WENDELL ST 2912 W WILCOX ST 2938 W JACKSON BLVD 832 N LAWNDALE AVE 1414 W MONROE ST 468 N JEFFERSON ST 2559 W MAYPOLE AVE 18 N CAMPBELL AVE 943 N HOMAN AVE 3148 W LAKE ST 2514 W MADISON ST | Owned by City - | RT-4 RT-4 RS-3 RM-5 RT-4 DS-5 M1-1 M1-1 RS-3 M1-3 C2-2 | 27 EAST GARFIELD PARK 27 EAST GARFIELD PARK 27 HUMBOLDT PARK 27 NEAR WEST SIDE 27 EAST GARFIELD PARK 27 WEST TOWN 27 NEAR WEST SIDE 27 NEAR WEST SIDE 27 HUMBOLDT PARK 27 EAST GARFIELD PARK 27 EAST GARFIELD PARK 27 NEAR WEST SIDE | Unverified - Partially Verified - Unverified - Partially Verified - Partially Verified Partially Verified Partially Verified Unverified - Partially Verified - Partially Verified - Partially Verified Partially Verified | 3/11/1965 - 7/9/2018 - 5/16/1966 - - 2/27/1980 - 2/8/1982 - |
| -04-420-010-0000 -13-108-043-0000 -13-108-043-0000 -13-116-300-0000 -02-330-029-0000 -17-102-040-0000 -13-109-046-0000 -09-107-004-0000 -12-419-009-0000 -12-419-009-0000 -12-423-021-0000 -12-427-031-0000 -12-427-041-0000 -12-312-010-0000 -12-313-009-13-0000 | 325 W WENDELL ST 2912 W WILCOX ST 2938 W JACKSON BLVD 832 N LAWNDALE AVE 1414 W MONROE ST 2813 W MONROE ST 468 N JEFFERSON ST 2559 W MAYPOLE AVE 18 N CAMPBELL AVE 943 N HOMAN AVE 3148 W LAKE ST 2514 W MADISON ST 2827 W MONROE ST | Owned by City | RT-4 RT-4 RS-3 RM-5 RT-4 DS-5 M1-1 M1-1 RS-3 M1-3 C2-2 RT-4 | 27 EAST GARFIELD PARK 27 EAST GARFIELD PARK 27 HUMBOLDT PARK 27 NEAR WEST SIDE 27 EAST GARFIELD PARK 27 WEST TOWN 27 NEAR WEST SIDE 27 HUMBOLDT PARK 27 EAST GARFIELD PARK 27 EAST GARFIELD PARK 27 EAST GARFIELD PARK 27 NEAR WEST SIDE 27 EAST GARFIELD PARK 27 EAST GARFIELD PARK | Unverified - Partially Verified - Partially Verified - Partially Verified - Partially Verified Partially Verified Partially Verified Unverified - Partially Verified - Partially Verified Partially Verified Partially Verified Partially Verified | 3/11/1965 - 7/9/2018 - 5/16/1966 - - 2/27/1980 - 2/8/1982 - |
| -04-420-010-000 -13-116-030-000 -13-116-030-0000 -02-330-029-0000 -13-109-046-0000 -13-109-046-0000 -12-419-009-0000 -12-427-056-0000 -02-423-021-0000 -12-320-010-0000 -12-427-041-0000 -13-109-013-0000 -13-309-013-0000 -13-309-013-0000 -12-330-0000 -12-330-0000 -12-330-0000 | 325 W WENDELL ST 2912 W WILCOX ST 2938 W JACKSON BLVD 832 N LAWNDALE AVE 1414 W MONROE ST 2813 W MONROE ST 468 N JEFFERSON ST 2559 W MAYPOLE AVE 18 N CAMPBELL AVE 943 N HOMAN AVE 3148 W LAKE ST 2514 W MADISON ST 2827 W MONROE ST 1816 W WALNUT ST | Owned by City | RT-4 RT-4 RS-3 RM-5 RT-4 DS-5 M1-1 M1-1 RS-3 M1-3 C2-2 RT-4 PMD 4 | 27 EAST GARFIELD PARK 27 EAST GARFIELD PARK 27 HUMBOLDT PARK 27 NEAR WEST SIDE 27 EAST GARFIELD PARK 27 WEST TOWN 27 NEAR WEST SIDE 27 NEAR WEST SIDE 27 NEAR WEST SIDE 27 HEAR WEST SIDE 27 HEAR WEST SIDE 27 HUMBOLDT PARK 27 EAST GARFIELD PARK 27 NEAR WEST SIDE 27 EAST GARFIELD PARK 27 NEAR WEST SIDE 27 EAST GARFIELD PARK 27 NEAR WEST SIDE | Unverified - Partially Verified - Partially Verified - Partially Verified - Partially Verified Partially Verified Partially Verified Unverified - Partially Verified - Partially Verified Partially Verified Partially Verified Partially Verified Partially Verified Partially Verified | 3/11/1965 - 7/9/2018 - 5/16/1966 - - 2/27/1980 - 2/8/1982 - 12/27/1979 - |
| -04-420-010-0000 -13-116-030-0000 -13-116-030-0000 -02-330-029-0000 -17-102-040-0000 -13-109-046-0000 -09-107-004-0000 -12-419-009-0000 -12-419-009-0000 -12-412-010-0000 -12-312-010-0000 -12-312-010-0000 -12-312-010-0000 -13-3109-013-0000 -13-1109-013-0000 -13-1109-013-0000 -13-112-330-045-0000 -08-218-025-0000 | 325 W WENDELL ST 2912 W WILCOX ST 2938 W JACKSON BLVD 832 N LAWNDALE AVE 1414 W MONROE ST 2813 W MONROE ST 468 N JEFFERSON ST 2559 W MAYPOLE AVE 18 N CAMPBELL AVE 943 N HOMAN AVE 3148 W LAKE ST 2514 W MADISON ST 2827 W MONROE ST 1816 W WALNUT ST 2914 W MADISON ST | Owned by City | RT-4 RT-4 RS-3 RM-5 RT-4 DS-5 M1-1 M1-1 RS-3 M1-3 C2-2 RT-4 PMD 4 C1-2 | 27 EAST GARFIELD PARK 27 EAST GARRIELD PARK 27 HUMBOLDT PARK 27 NEAR WEST SIDE 27 EAST GARFIELD PARK 27 WEST TOWN 27 NEAR WEST SIDE 27 NEAR WEST SIDE 27 NEAR WEST SIDE 27 HUMBOLDT PARK 27 EAST GARFIELD PARK 27 NEAR WEST SIDE 27 EAST GARFIELD PARK | Unverified - Partially Verified - Partially Verified - Partially Verified - Partially Verified Partially Verified Partially Verified - Partially Verified - Partially Verified | 3/11/1965 - 7/9/2018 - 5/16/1966 2/27/1980 - 2/8/1982 - 12/27/1979 - |
| -04-420-010-0000 -13-13-08-043-0000 -13-13-16-030-0000 -02-330-029-0000 -17-102-040-0000 -13-109-046-0000 -09-107-004-0000 -12-419-009-0000 -12-419-009-0000 -12-419-009-0000 -12-312-011-0000 -12-312-011-0000 -12-312-011-0000 -13-3109-013-0000 -07-409-039-0000 -12-33-0045-0000 -08-218-025-0000 -12-312-0000 | 325 W WENDELL ST 2912 W WILCOX ST 2938 W JACKSON BLVD 832 N LAWNDALE AVE 1414 W MONROE ST 2813 W MONROE ST 468 N JEFFERSON ST 2559 W MAYPOLE AVE 118 N CAMPBELL AVE 943 N HOMAN AVE 3148 W LAKE ST 2514 W MADDISON ST 2827 W MONROE ST 1816 W WALNUT ST 2914 W WALDISON ST 1014 W ERIE ST | Owned by City | RT-4 RT-4 RS-3 RM-5 RT-4 DS-5 M1-1 M1-1 RS-3 M1-3 C2-2 RT-4 PMD 4 C1-2 B2-5 | 27 EAST GARFIELD PARK 27 EAST GARFIELD PARK 27 HUMBOLDT PARK 27 NEAR WEST SIDE 27 EAST GARFIELD PARK 27 WEST TOWN 27 NEAR WEST SIDE 27 NEAR WEST SIDE 27 HUMBOLDT PARK 27 EAST GARFIELD PARK 27 NEAR WEST SIDE 27 EAST GARFIELD PARK 27 WEST TOWN | Unverified - Partially Verified - | 3/11/1965 - 7/9/2018 - 5/16/1966 - 2/27/1980 - 2/8/1982 - 12/27/1979 - 3/24/1982 - |
| **P-04-420-010-0000 -i-13-116-030-0000 -i-13-116-030-0000 -i-02-330-029-0000 ***P-17-102-040-0000 -i-13-109-046-0000 -i-12-419-009-0000 -i-12-419-009-0000 -i-12-427-056-0000 -i-12-312-010-0000 -i-12-312-010-0000 -i-12-312-010-0000 -i-12-312-010-0000 -i-12-312-010-0000 -i-12-312-010-0000 -i-12-312-010-0000 -i-12-312-010-0000 -i-12-312-010-0000 -i-12-311-010-0000 -i-12-310-010-0000 -i-12-310-010-0000 -i-12-310-010-0000 -i-12-311-010-0000 -i-12-310-011-0000 | 325 W WENDELL ST 2912 W WILCOX ST 2938 W JACKSON BLVD 832 N LAWNDALE AVE 1414 W MONROE ST 2813 W MONROE ST 468 N JEFFERSON ST 2559 W MAYPOLE AVE 18 N CAMPBELL AVE 943 N HOMAN AVE 3148 W LAKE ST 2514 W MADISON ST 2827 W MONROE ST 1816 W WALNUT ST 2914 W MADISON ST 1914 W MADISON ST 1914 W MADISON ST 1915 W WALNUT ST 1914 W MADISON ST 1014 W ERIE ST 1014 W ERIE ST | Owned by City | RT-4 RT-4 RS-3 RM-5 RT-4 DS-5 M1-1 M1-1 RS-3 M1-3 C2-2 RT-4 PMD 4 C1-2 B2-5 M1-1 | 27 EAST GARFIELD PARK 27 EAST GARFIELD PARK 27 HUMBOLDT PARK 27 NEAR WEST SIDE 27 EAST GARFIELD PARK 27 WEST TOWN 27 NEAR WEST SIDE 27 NEAR WEST SIDE 27 NEAR WEST SIDE 27 HEAR WEST SIDE 27 HEAR WEST SIDE 27 HEAR WEST SIDE 27 EAST GARFIELD PARK 27 NEAR WEST SIDE 27 EAST GARFIELD PARK 27 NEAR WEST SIDE 27 EAST GARFIELD PARK 27 NEAR WEST SIDE 27 EAST GARFIELD PARK 27 WEST TOWN 27 NEAR WEST SIDE | Unverified - Partially Verified - Partially Verifie | 3/11/1965 - 7/9/2018 - 5/16/1966 2/27/1980 - 2/8/1982 - 12/27/1979 - 3/24/1982 - 8/6/1968 - |
| -04-420-010-0000 -13-116-030-0000 -13-116-030-0000 -02-330-029-0000 -17-102-040-0000 -13-119-040-0000 -12-419-009-0000 -12-419-009-0000 -12-419-009-0000 -12-412-010-0000 -12-312-010-0000 -12-312-010-0000 -13-310-013-0000 -07-409-039-0000 -13-13-130-013-0000 -08-218-025-0000 -13-13-130-013-0000 -07-419-005-0000 -13-13-111-021-0000 -13-111-011-0000 | 325 W WENDELL ST 2912 W WILCOX ST 2938 W JACKSON BLVD 832 N LAWNDALE AVE 1414 W MONROE ST 2813 W MONROE ST 468 N JEFFERSON ST 2559 W MAYPOLE AVE 18 N CAMPBELL AVE 943 N HOMAN AVE 3148 W LAKE ST 2514 W MADISON ST 2827 W MONROE ST 1816 W WALNUT ST 2914 W MEIE ST 2601 W MAYPOLE AVE 2852 W ADAMS ST | Owned by City | RT-4 RT-4 RS-3 RM-5 RT-4 DS-5 M1-1 M1-1 RS-3 M1-3 C2-2 RT-4 PMD 4 C1-2 B2-5 M1-1 RT-4 | 27 EAST GARFIELD PARK 27 EAST GARRIELD PARK 27 HUMBOLDT PARK 27 NEAR WEST SIDE 27 EAST GARFIELD PARK 27 WEST TOWN 27 NEAR WEST SIDE 27 NEAR WEST SIDE 27 HUMBOLDT PARK 27 NEAR WEST SIDE 27 EAST GARFIELD PARK 27 NEAR WEST SIDE 27 EAST GARFIELD PARK 27 NEAR WEST SIDE 27 EAST GARFIELD PARK 27 WEAR WEST SIDE 27 EAST GARFIELD PARK 27 WEST TOWN 27 NEAR WEST SIDE 27 EAST GARFIELD PARK 27 WEST TOWN 27 NEAR WEST SIDE 27 EAST GARFIELD PARK 27 WEST TOWN 27 NEAR WEST SIDE 27 EAST GARFIELD PARK | Unverified - Partially Verified - | 3/11/1965 - 7/9/2018 - 5/16/1966 2/27/1980 - 2/8/1982 - 12/27/1979 - 3/24/1982 - 8/6/1968 - |
| -04-420-010-0000 -1-3-108-043-0000 -1-3-116-030-0000 -1-3-116-030-0000 -1-3-109-046-0000 -1-3-109-046-0000 -1-3-109-046-0000 -1-2-419-009-0000 -1-2-419-009-0000 -1-2-427-056-0000 -1-2-310-10-0000 -1-2-310-10-0000 -1-2-310-0000 -1-2-310-0000 -1-3-310-0000 -1-3-310-0000 -1-3-310-0000 -1-3-310-0000 -1-3-310-0000 -1-3-310-0000 -1-3-310-0000 -1-3-310-0000 -1-3-310-0000 -1-3-310-0000 -1-3-310-0000 -1-3-310-0000 -1-3-310-0000 -1-3-310-0000 -1-3-310-4016-0000 | 325 W WENDELL ST 2912 W WILCOX ST 2938 W JACKSON BLVD 832 N LAWNDALE AVE 1414 W MONROE ST 2813 W MONROE ST 468 N JEFFERSON ST 2559 W MAYPOLE AVE 18 N CAMPBELL AVE 943 N HOMAN AVE 3148 W LAKE ST 2514 W MADISON ST 2827 W MONROE ST 1816 W WALNUT ST 2914 W MADISON ST 1014 W ERIE ST 2601 W MAYPOLE AVE 2852 W ADAMS ST 1625 W WASHINGTON BLVD 2122 W MADISON ST | Owned by City | RT-4 RT-4 RS-3 RM-5 RT-4 DS-5 RT-4 DS-5 M1-1 M1-1 RS-3 C2-2 RT-4 PMD 4 C1-2 B2-5 M1-1 RT-4 RT-4 RM-5 RT-4 RM-5 RT-4 | 27 EAST GARFIELD PARK 27 EAST GARFIELD PARK 27 HUMBOLDT PARK 27 NEAR WEST SIDE 27 EAST GARFIELD PARK 27 WEST TOWN 27 NEAR WEST SIDE 27 NEAR WEST SIDE 27 NEAR WEST SIDE 27 HUMBOLDT PARK 27 EAST GARFIELD PARK 27 NEAR WEST SIDE 27 EAST GARFIELD PARK 27 NEAR WEST SIDE 27 EAST GARFIELD PARK 27 NEAR WEST SIDE 27 EAST GARFIELD PARK 27 WEST TOWN 27 NEAR WEST SIDE 27 EAST GARFIELD PARK 27 WEST TOWN 27 NEAR WEST SIDE 27 EAST GARFIELD PARK 27 WEST TOWN 27 NEAR WEST SIDE 27 EAST GARFIELD PARK 27 NEAR WEST SIDE | Unverified - Partially Verified - | 3/11/1965 - 7/9/2018 - 5/16/1966 2/27/1980 - 2/8/1982 - 12/27/1979 - 3/24/1982 - 8/6/1968 - |
| -04-420-010-0000 -13-116-030-0000 -13-116-030-0000 -02-330-029-0000 -17-102-040-0000 -13-109-046-0000 -09-107-004-0000 -12-419-009-0000 -12-419-009-0000 -12-419-009-0000 -12-419-009-0000 -12-312-010-0000 -12-312-010-0000 -13-3109-013-0000 -07-409-039-0000 -13-3109-013-0000 -08-218-025-0000 -13-31-310-013-0000 -07-409-039-0000 -13-31-310-013-0000 -07-430-015-0000 -13-31-310-015-0000 -13-31-310-015-0000 -13-31-0000 -13-31-0000 -13-31-0000 -13-31-0000 -13-31-0000 | 325 W WENDELL ST 2912 W WILCOX ST 2938 W JACKSON BLVD 832 N LAWNDALE AVE 1414 W MONROE ST 2813 W MONROE ST 468 N JEFFERSON ST 2559 W MAYPOLE AVE 18 N CAMPBELL AVE 943 N HOMAN AVE 3148 W LAKE ST 2514 W MADISON ST 2827 W MONROE ST 1816 W WALNUT ST 2914 W MADISON ST 1014 W ERIE ST 2601 W MAYPOLE AVE 2852 W ADAMS ST 1625 W WASHINGTON BLVD 2122 W MADISON ST 2948 W FIFTH AVE 2948 W FIFTH AVE 2103 W MADISON ST | Owned by City | RT-4 RT-4 RS-3 RM-5 RT-4 DS-5 M1-1 M1-1 RS-3 M1-3 C2-2 RT-4 PMD 4 C1-2 B2-5 M1-1 RT-4 RM-5 RT-4 RM-5 RT-4 RM-5 RT-4 RM-5 | 27 EAST GARFIELD PARK 27 EAST GARFIELD PARK 27 HUMBOLDT PARK 27 HUMBOLDT PARK 27 NEAR WEST SIDE 27 EAST GARFIELD PARK 27 WEST TOWN 27 NEAR WEST SIDE 27 NEAR WEST SIDE 27 HUMBOLDT PARK 27 EAST GARFIELD PARK 27 NEAR WEST SIDE 27 EAST GARFIELD PARK 27 NEAR WEST SIDE 27 EAST GARFIELD PARK 27 NEAR WEST SIDE 27 EAST GARFIELD PARK 27 WEST TOWN 27 NEAR WEST SIDE 27 EAST GARFIELD PARK 27 WEST TOWN 27 NEAR WEST SIDE 27 EAST GARFIELD PARK 27 NEAR WEST SIDE 27 EAST GARFIELD PARK 27 NEAR WEST SIDE 27 EAST GARFIELD PARK 27 NEAR WEST SIDE | Unverified - Partially Verified - Verifie | 3/11/1965 - 7/9/2018 - 5/16/1966 - 2/27/1980 - 2/8/1982 - 12/27/1979 - 3/24/1982 - 8/6/1968 - 9/1/1971 - |
| 7-04-420-010-0000 5-13-116-030-0000 5-13-116-030-0000 5-02-330-029-0000 7-17-102-040-0000 5-13-119-030-0000 5-12-319-030-0000 5-12-319-030-0000 5-12-319-030-0000 5-12-312-010-0000 5-12-312-010-0000 5-12-312-010-0000 5-12-312-010-0000 5-13-3109-013-0000 7-07-439-039-0000 5-13-31-310-013-0000 7-07-430-015-0000 7-07-430-015-0000 7-13-110-010-0000 7-13-110-0000 7-13-110-0000 7-13-110-0000 7-13-110-0000 7-13-110-0000 7-13-110-0000 7-13-110-0000 7-13-110-10000 7-13-110-0000 7-13-110-0010 | 325 W WENDELL ST 2912 W WILCOX ST 2938 W JACKSON BLVD 832 N LAWNDALE AVE 1414 W MONROE ST 2813 W MONROE ST 468 N JEFFERSON ST 2559 W MAYPOLE AVE 18 N CAMPBELL AVE 943 N HOMAN AVE 3148 W LAKE ST 2514 W MADISON ST 2827 W MONROE ST 1816 W WALNUT ST 2914 W MADISON ST 1014 W ERIE ST 2601 W MAYPOLE AVE 2852 W ADAMS ST 1625 W WASHINGTON BLVD 2122 W MADISON ST | Owned by City | RT-4 RT-4 RS-3 RM-5 RT-4 DS-5 RT-4 DS-5 M1-1 M1-1 RS-3 C2-2 RT-4 PMD 4 C1-2 B2-5 M1-1 RT-4 RT-4 RM-5 RT-4 RM-5 RT-4 | 27 EAST GARFIELD PARK 27 EAST GARRIELD PARK 27 HAMBOLDT PARK 27 NEAR WEST SIDE 27 EAST GARFIELD PARK 27 WEST TOWN 27 NEAR WEST SIDE 27 NEAR WEST SIDE 27 HAMBOLDT PARK 27 HEAR WEST SIDE 27 HAMBOLDT PARK 27 NEAR WEST SIDE 27 EAST GARFIELD PARK 27 NEAR WEST SIDE 27 EAST GARFIELD PARK 27 WEAR WEST SIDE 27 EAST GARFIELD PARK 27 WEST TOWN 27 NEAR WEST SIDE 27 EAST GARFIELD PARK 27 WEST TOWN 27 NEAR WEST SIDE 27 EAST GARFIELD PARK 27 WEAR WEST SIDE 27 EAST GARFIELD PARK 27 NEAR WEST SIDE 27 EAST GARFIELD PARK | Unverified - Partially Verified - Unverified - Unverified - Unverified - Verified - | 3/11/1965 - 7/9/2018 - 5/16/1966 2/27/1980 - 2/8/1982 - 12/27/1979 - 3/24/1982 - 8/6/1968 - 9/1/1971 - |
| 7-04-420-010-0000 5-13-116-030-0000 5-13-116-030-0000 5-02-330-029-0000 7-17-102-040-0000 5-13-109-046-0000 5-13-109-046-0000 5-12-419-009-0000 5-12-427-056-0000 5-12-427-056-0000 5-12-427-041-0000 5-12-427-041-0000 5-12-430-041-0000 5-12-430-041-0000 5-12-419-0000 5-12-419-0000 5-12-419-0000 5-12-419-0000 7-08-218-025-0000 5-13-110-021-0000 7-18-102-0000 7-18-102-0000 7-18-102-007-0000 5-13-110-015-0000 7-18-102-007-0000 5-13-110-015-0000 7-18-102-015-0000 | 325 W WENDELL ST 2912 W WILCOX ST 2938 W JACKSON BLVD 832 N LAWNDALE AVE 1414 W MONROE ST 2813 W MONROE ST 468 N JEFFERSON ST 2559 W MAYPOLE AVE 18 N CAMPBELL AVE 943 N HOMAN AVE 3148 W LAKE ST 2514 W MADISON ST 2827 W MONROE ST 1816 W WALNUT ST 2914 W MONSOE ST 1014 W ERIE ST 2601 W MAYPOLE AVE 2852 W ADAMS ST 1625 W WASHINGTON BLVD 2122 W MADISON ST 2948 W FIFTH AVE 2103 W MADISON ST 115 S CALIFORNIA AVE 1714 W ADAMS ST | Owned by City | RT-4 RT-4 RT-4 RS-3 RM-5 RT-6 DS-5 M1-1 M1-1 RS-3 M1-3 C2-2 RT-4 PMID 4 C1-2 B2-5 M1-1 RT-4 RT-4 RT-4 RT-4 RT-4 RT-4 RT-4 B1-3 B3-2 C1-3 | 27 EAST GARFIELD PARK 27 EAST GARFIELD PARK 27 HUMBOLDT PARK 27 NEAR WEST SIDE 27 EAST GARFIELD PARK 27 WEST TOWN 27 NEAR WEST SIDE 27 HUMBOLDT PARK 27 EAST GARFIELD PARK 27 EAST GARFIELD PARK 27 EAST GARFIELD PARK 27 NEAR WEST SIDE 27 EAST GARFIELD PARK 27 WEAR WEST SIDE 27 EAST GARFIELD PARK 27 WEST TOWN 27 NEAR WEST SIDE 27 EAST GARFIELD PARK 27 WEST TOWN 27 NEAR WEST SIDE 27 EAST GARFIELD PARK 27 NEAR WEST SIDE | Unverified - Partially Verified - Unverified - Verified - Ve | 3/11/1965 - 7/9/2018 - 5/16/1966 2/27/1980 - 2/8/1982 - 12/27/1979 - 3/24/1982 - 8/6/1968 - 9/1/1971 - |
| 7-04-420-010-0000 6-13-108-043-0000 6-13-116-030-0000 6-02-330-029-0000 7-17-102-040-0000 6-13-109-040-0000 6-13-109-040-0000 6-13-109-040-0000 6-13-2419-009-0000 6-12-419-009-0000 6-12-312-010-0000 6-13-312-010-0000 6-13-312-010-0000 6-13-310-013-0000 7-07-409-039-0000 6-13-310-013-0000 7-07-409-039-0000 6-13-310-013-0000 7-18-102-007-0000 6-13-110-010-0000 7-18-102-007-0000 6-13-104-016-0000 7-18-102-015-0000 7-18-102-015-0000 7-18-102-015-0000 7-18-102-015-0000 7-18-102-015-0000 7-18-102-015-0000 7-18-102-015-0000 7-18-102-015-0000 7-18-102-015-0000 7-18-102-015-0000 7-18-102-015-0000 7-18-102-015-0000 7-18-102-015-0000 7-18-102-015-0000 7-18-102-015-0000 7-18-102-015-0000 7-18-102-015-0000 | 325 W WENDELL ST 2912 W WILCOX ST 2938 W JACKSON BLVD 832 N LAWNDALE AVE 1414 W MONROE ST 2813 W MONROE ST 468 N JEFFERSON ST 2559 W MAYPOLE AVE 18 N CAMPBELL AVE 943 N HOMAN AVE 3148 W LAKE ST 2514 W MADISON ST 2827 W MONROE ST 1816 W WALNUT ST 2914 W MADISON ST 1014 W ERIE ST 2601 W MAYPOLE AVE 2852 W ADAMS ST 1625 W WASHINGTON BLVD 2122 W MADISON ST 12948 W FIFTH AVE 2103 W MADISON ST 115 S CALIFORNIA AVE 1714 W ADAMS ST 115 S CALIFORNIA AVE 1714 W ADAMS ST | Owned by City | RT-4 RT-4 RS-3 RM-5 RT-4 DS-5 M1-1 M1-1 RS-3 M1-3 C2-2 RT-4 PMD 4 C1-2 B2-5 M1-1 RT-4 RM-5 RT-4 RT-4 RT-4 RT-4 RT-4 RT-4 RT-4 RT-4 | 27 EAST GARFIELD PARK 27 EAST GARFIELD PARK 27 HUMBOLDT PARK 27 HUMBOLDT PARK 27 NEAR WEST SIDE 27 EAST GARFIELD PARK 27 WEST TOWN 27 NEAR WEST SIDE 27 NEAR WEST SIDE 27 HUMBOLDT PARK 27 EAST GARFIELD PARK 27 NEAR WEST SIDE 27 EAST GARFIELD PARK 27 NEAR WEST SIDE 27 EAST GARFIELD PARK 27 NEAR WEST SIDE 27 EAST GARFIELD PARK 27 WEST TOWN 27 NEAR WEST SIDE 27 EAST GARFIELD PARK 27 WEST TOWN 27 NEAR WEST SIDE 27 EAST GARFIELD PARK 27 NEAR WEST SIDE | Unverified - Partially Verified - Unverified - Unverified - Unverified - Unverified - Partially Verified - Partial | 3/11/1965 - 7/9/2018 - 5/16/1966 - 2/27/1980 - 2/8/1982 - 12/27/1979 - 3/24/1982 - 8/6/1968 - 9/1/1971 - 7/31/1978 - |
| **P-04-420-010-0000 -i-13-116-030-0000 -i-13-116-030-0000 -i-13-108-030-029-0000 **P-17-102-040-0000 -i-13-109-046-0000 -i-13-109-046-0000 -i-12-419-009-0000 -i-12-427-056-0000 -i-12-427-056-0000 -i-12-427-041-0000 -i-12-427-041-0000 -i-13-109-013-0000 -i-12-430-010-0000 -i-13-109-013-0000 -i-13-111-021-0000 -i-13-109-013-0000 -i-13-111-021-0000 -i-13-109-013-0000 -i-13-111-021-0000 -i-13-109-013-0000 -i-13-109-013-0000 -i-13-109-013-0000 -i-13-109-013-0000 -i-13-109-013-0000 -i-13-109-013-0000 -i-13-109-013-0000 -i-13-111-021-0000 -i-13-109-013-0000 -i-13-111-021-0000 -i-13-111-021-0000 -i-13-111-021-0000 -i-13-111-021-0000 -i-13-111-021-0000 -i-13-111-021-0000 | 325 W WENDELL ST 2912 W WILCOX ST 2938 W JACKSON BLVD 832 N LAWNDALE AVE 1414 W MONROE ST 468 N JEFFERSON ST 2559 W MAYPOLE AVE 18 N CAMPBELL AVE 943 N HOMAN AVE 3148 W LAKE ST 2514 W MADISON ST 2827 W MONROE ST 1816 W WALNUT ST 2914 W MADISON ST 1014 W ENE ST 2601 W MAYPOLE AVE 2852 W ADAMS ST 1625 W WASHINGTON BLVD 2122 W MADISON ST 2948 W FIFTH AVE 2103 W MADISON ST 115 S CALIFORNIA AVE 1714 W ADAMS ST 210 S BELL AVE 2856 W ADAMS ST | Owned by City | RT-4 RT-4 RS-3 RM-5 RT-4 DS-5 M1-1 M1-1 RS-3 M1-3 C2-2 RT-4 PMD 4 C1-2 B2-5 M1-1 RT-4 RT-4 RT-4 RT-5 RT-4 B1-3 B3-2 C1-3 RM-5 RT-4 | 27 EAST GARFIELD PARK 27 EAST GARRIELD PARK 27 HAMBOLDT PARK 27 NEAR WEST SIDE 27 EAST GARRIELD PARK 27 NEAR WEST SIDE 27 EAST GARRIELD PARK 27 WEST TOWN 27 NEAR WEST SIDE 27 NEAR WEST SIDE 27 HAMBOLDT PARK 27 NEAR WEST SIDE 27 HAMBOLDT PARK 27 NEAR WEST SIDE 27 EAST GARFIELD PARK 27 NEAR WEST SIDE 27 EAST GARRIELD PARK 27 WEST TOWN 27 NEAR WEST SIDE 27 EAST GARRIELD PARK 27 NEAR WEST SIDE | Unverified - Partially Verified - Unverified - Unverified - Unverified - Partially Verified - | 3/11/1965 - 7/9/2018 - 5/16/1966 2/27/1980 - 2/8/1982 - 12/27/1979 - 3/24/1982 - 8/6/1968 - 9/1/1971 - |
| 7-05-412-005-0000 7-05-412-005-0000 6-13-116-030-0000 6-13-116-030-0000 6-13-116-030-0000 6-13-109-040-0000 6-13-109-040-0000 6-13-109-040-0000 6-13-109-040-0000 6-12-419-009-0000 6-12-419-009-0000 6-12-419-0000 6-12-419-0000 6-12-419-0010-0000 6-12-419-0010-0000 6-12-419-0010-0000 6-12-419-0010-0000 6-12-419-005-0000 6-12-419-005-0000 6-13-111-021-00000 7-18-102-0010-0000 7-18-102-0010-0000 7-18-102-0010-0000 7-18-102-0010-0000 7-18-101-00000 7-18-101-00000 7-18-101-00000 7-18-101-00000 7-18-101-00000 7-18-101-00000 7-18-101-00000 7-18-101-00000 7-18-101-00000 7-18-101-00000 7-18-101-00000 7-18-101-00000 7-18-101-00000 7-18-101-000000 7-18-101-000000 7-18-101-000000 7-18-101-000000 7-18-101-0000000 7-18-101-00000000 7-18-101-000000000 7-18-101-0000000000000000000000000000000 | 325 W WENDELL ST 2912 W WILCOX ST 2938 W JACKSON BLVD 832 N LAWNDALE AVE 1414 W MONROE ST 2813 W MONROE ST 468 N JEFFERSON ST 2559 W MAYPOLE AVE 18 N CAMPBELL AVE 943 N HOMAN AVE 3148 W LAKE ST 2514 W MADISON ST 2827 W MONROE ST 1816 W WALNUT ST 2914 W MADISON ST 1014 W ERIE ST 2601 W MAYPOLE AVE 2852 W ADAMS ST 1625 W WASHINGTON BLVD 2122 W MADISON ST 12948 W FIFTH AVE 2103 W MADISON ST 115 S CALIFORNIA AVE 1714 W ADAMS ST 115 S CALIFORNIA AVE 1714 W ADAMS ST | Owned by City | RT-4 RT-4 RS-3 RM-5 RT-4 DS-5 M1-1 M1-1 RS-3 M1-3 C2-2 RT-4 PMD 4 C1-2 B2-5 M1-1 RT-4 RM-5 RT-4 RT-4 RT-4 RT-4 RT-4 RT-4 RT-4 RT-4 | 27 EAST GARFIELD PARK 27 EAST GARFIELD PARK 27 HUMBOLDT PARK 27 HUMBOLDT PARK 27 NEAR WEST SIDE 27 EAST GARFIELD PARK 27 WEST TOWN 27 NEAR WEST SIDE 27 NEAR WEST SIDE 27 HUMBOLDT PARK 27 EAST GARFIELD PARK 27 NEAR WEST SIDE 27 EAST GARFIELD PARK 27 NEAR WEST SIDE 27 EAST GARFIELD PARK 27 NEAR WEST SIDE 27 EAST GARFIELD PARK 27 WEST TOWN 27 NEAR WEST SIDE 27 EAST GARFIELD PARK 27 WEST TOWN 27 NEAR WEST SIDE 27 EAST GARFIELD PARK 27 NEAR WEST SIDE | Unverified - Partially Verified - Unverified - Unverified - Unverified - Unverified - Partially Verified - Partial | 3/11/1965 - 7/9/2018 - 5/16/1966 - 2/27/1980 - 2/8/1982 - 12/27/1979 - 3/24/1982 - 8/6/1968 - 9/1/1971 - 7/31/1978 - |

| 17-09-107-006-0000 | 460 N JEFFERSON ST | Owned by City - | DS-5 | 27 WEST TOWN | Partially Verified | 7/9/2018 - |
|------------------------------------------|----------------------------------------------|------------------------------------|---------------|------------------------------------------------|------------------------------------------|------------------------------|
| 17-18-102-020-0000 | 21 S LEAVITT ST 2920 W MADISON ST | Owned by City - Owned by City - | RM-5 C1-2 | 27 NEAR WEST SIDE 27 EAST GARFIELD PARK | Partially Verified - | 12/14/1072 |
| 16-12-330-037-0000 16-12-312-009-0000 | 3152 W LAKE ST | Owned by City - Owned by City - | C1-2 C1-3 | 27 EAST GARFIELD PARK 27 EAST GARFIELD PARK | Partially Verified Partially Verified | 12/14/1973 - 12/14/1973 - |
| 16-12-323-006-0000 | 129 N MOZART ST | Owned by City - | M1-2 | 27 EAST GARFIELD PARK | Partially Verified | 4/13/1976 - |
| 16-13-108-006-0000 | 2955 W FIFTH AVE | Owned by City - | C1-2 | 27 EAST GARFIELD PARK | Partially Verified | 9/6/1977 - |
| 16-12-423-063-0000 | 2563 W WASHINGTON BLVD | Owned by City - | M1-1 | 27 NEAR WEST SIDE | Partially Verified | 7/27/1973 - |
| 16-02-330-002-0000 | 855 N RIDGEWAY AVE | Owned by City - | RS-3 | 27 HUMBOLDT PARK | Unverified - | = |
| 16-12-415-028-0000 | 2665 W LAKE ST | Owned by City - | M1-2 | 27 EAST GARFIELD PARK | Partially Verified | 12/6/1979 - |
| 17-09-107-005-0000 | 464 N JEFFERSON ST | Owned by City - | DS-5 | 27 WEST TOWN | Partially Verified | 7/9/2018 - |
| 17-04-420-022-0000 | 316 W OAK ST | Owned by City - | PD 477 | 27 NEAR NORTH SIDE | Partially Verified - | = |
| 16-12-314-025-0000 | 219 N SACRAMENTO BLVD | Owned by City - Owned by City - | M1-2 | 27 EAST GARFIELD PARK | Unverified - | - |
| 16-13-121-007-0000 16-02-324-001-0000 | 2943 W JACKSON BLVD 959 N MONTICELLO AVE | | RT-4 B1-1 | 27 EAST GARFIELD PARK 27 HUMBOLDT PARK | Unverified - | = |
| 16-02-324-001-0000 | 2922 W MADISON ST | Owned by City - Owned by City - | C1-2 | 27 EAST GARFIELD PARK | Unverified - Partially Verified | 10/5/1978 - |
| 16-11-411-067-0000 | 3328 W LAKE ST | Owned by City - | M1-3 | 28 EAST GARFIELD PARK | Unverified - | 10/3/1378 - |
| 16-10-411-021-0000 | 4040 W MAYPOLE AVE | Owned by City - | RT-4 | 28 WEST GARFIELD PARK | Verified | 5/13/2011 - |
| 16-11-410-034-0000 | 3428 W LAKE ST | Owned by City - | M1-3 | 28 EAST GARFIELD PARK | Unverified - | - |
| 16-11-411-010-0000 | 3337 W WALNUT ST | Owned by City - | RT-4 | 28 EAST GARFIELD PARK | Unverified - | = |
| 16-11-407-050-0000 | 3400 W WALNUT ST | Owned by City - | RT-4 | 28 EAST GARFIELD PARK | Unverified - | = |
| 16-10-405-036-0000 | 4220 W LAKE ST | Owned by City - | PMD 9 | 28 WEST GARFIELD PARK | Unverified - | - |
| 16-11-305-020-0000 | 254 N HARDING AVE | Owned by City - | M1-2 | 28 WEST GARFIELD PARK | Unverified - | - |
| 16-10-410-022-0000 | 4158 W MAYPOLE AVE | Owned by City - | RT-4 | 28 WEST GARFIELD PARK | Partially Verified | 5/9/1978 - |
| 16-11-411-062-0000 | 3344 W LAKE ST | Owned by City - | B3-3 | 28 EAST GARFIELD PARK | Unverified - | - |
| 16-11-411-064-0000 16-13-107-044-0000 | 3338 W LAKE ST 3116 W FIFTH AVE | Owned by City - | M1-3 C1-3 | 28 EAST GARFIELD PARK 28 EAST GARFIELD PARK | Unverified - Unverified - | = |
| 16-10-103-028-0000 | 4644 W HURON ST | Owned by City - Owned by City - | M1-1 | 28 AUSTIN | Unverified - | - |
| 16-13-329-032-0000 | 2920 W ROOSEVELT RD | Owned by City - | C1-3 | 28 NORTH LAWNDALE | Verified | 9/27/2000 - |
| 16-13-404-034-0000 | 2722 W LEXINGTON ST | Owned by City - | RT-4 | 28 EAST GARFIELD PARK | Unverified - | 5/27/2000 |
| 16-14-215-008-0000 | 3441 W FIFTH AVE | Owned by City - | PD 267 | 28 EAST GARFIELD PARK | Unverified - | - |
| 16-14-216-016-0000 | 3515 W FIFTH AVE | Owned by City - | B3-3 | 28 EAST GARFIELD PARK | Unverified - | - |
| 16-15-113-015-0000 | 4650 W GLADYS AVE | Owned by City - | RS-3 | 28 AUSTIN | Unverified - | = |
| 16-15-113-016-0000 | 4648 W GLADYS AVE | Owned by City - | RS-3 | 28 AUSTIN | Unverified - | - |
| 16-15-114-014-0000 | 4505 W ADAMS ST | Owned by City - | RT-4 | 28 WEST GARFIELD PARK | Unverified - | - |
| 16-15-116-001-0000 | 333 S CICERO AVE | Owned by City - | B3-2 | 28 AUSTIN | Unverified - | - |
| 16-16-205-019-0000 | 4849 W MONROE ST | Owned by City - | RS-3 | 28 AUSTIN | Unverified - | = |
| 16-14-219-011-0000 | 327 S HOMAN AVE | Owned by City - | RM-5 | 28 EAST GARFIELD PARK | Unverified - | - |
| 16-15-110-002-0000 | 4533 W WILCOX ST | Owned by City - | M1-2 | 28 WEST GARFIELD PARK | Unverified - | = |
| 16-16-211-020-0000 | 234 S CICERO AVE | Owned by City - Owned by City - | B3-2 RM-5 | 28 AUSTIN 28 WEST GARFIELD PARK | Unverified - Unverified - | = |
| 16-11-312-007-0000 16-12-328-009-0000 | 3843 W WASHINGTON BLVD 3133 W WARREN BLVD | Owned by City - | RM-5 | 28 EAST GARFIELD PARK | Unverified - | - |
| 16-11-414-033-0000 | 3322 W WARREN BLVD | Owned by City - | RM-5 | 28 EAST GARFIELD PARK | Partially Verified | 10/22/1979 - |
| 16-10-421-002-0000 | 131 N KARLOV AVE | Owned by City - | RT-4 | 28 WEST GARFIELD PARK | Unverified - | - |
| 16-11-308-010-0000 | 3837 W MAYPOLE AVE | Owned by City - | RM-5 | 28 WEST GARFIELD PARK | Partially Verified | 6/30/1976 - |
| 16-10-407-011-0000 | 4033 W CARROLL AVE | Owned by City - | M1-2 | 28 WEST GARFIELD PARK | Unverified - | - |
| 16-10-405-001-0000 | 4259 W CARROLL AVE | Owned by City - | RS-3 | 28 WEST GARFIELD PARK | Unverified - | = |
| 16-10-405-014-0000 | 4227 W CARROLL AVE | Owned by City - | RS-3 | 28 WEST GARFIELD PARK | Unverified - | - |
| 16-11-404-026-0000 | 3452 W FULTON BLVD | Owned by City - | RT-4 | 28 EAST GARFIELD PARK | Unverified - | - |
| 16-11-402-036-0000 | 3232 W CARROLL AVE | Owned by City - | M1-2 | 28 EAST GARFIELD PARK | Partially Verified | 12/15/1978 - |
| 16-14-208-022-0000 | 3500 W JACKSON BLVD | Owned by City - | RM-5 | 28 EAST GARFIELD PARK | Verified | 4/9/2001 - |
| 17-18-320-042-0000 | 2140 W OGDEN AVE | Owned by City Y | PD 30 | 28 NEAR WEST SIDE | Partially Verified - | - |
| 17-18-320-043-0000 | 2142 W OGDEN AVE 1350 S WASHTENAW AVE | Owned by City Y | PD 30 RT-4 | 28 NEAR WEST SIDE 28 NORTH LAWNDALE | Partially Verified - | - |
| 16-24-207-070-0000 16-15-124-006-0000 | 4447 W GLADYS AVE | Owned by City - Owned by City - | RT-4 | 28 WEST GARFIELD PARK | Unverified - Verified | 8/12/1985 - |
| 16-13-107-009-0000 | 3151 W MONROE ST | Owned by City - | RM-5 | 28 EAST GARFIELD PARK | Verified | 12/16/1974 - |
| 16-10-408-024-0000 | 4320 W MAYPOLE AVE | Owned by City - | RT-4 | 28 WEST GARFIELD PARK | Unverified - | 12/10/13/4 |
| 16-13-217-027-0000 | 2636 W GLADYS AVE | Owned by City - | M1-3 | 28 EAST GARFIELD PARK | Verified | 3/22/1991 - |
| 16-13-329-036-0000 | 2910 W ROOSEVELT RD | Owned by City - | C1-3 | 28 NORTH LAWNDALE | Verified | 11/9/1989 - |
| 16-09-424-002-0000 | 4853 W WEST END AVE | Owned by City - | RT-4 | 28 AUSTIN | Unverified - | = |
| 16-13-107-017-0000 | 3131 W MONROE ST | Owned by City - | RM-5 | 28 EAST GARFIELD PARK | Verified | 4/16/2001 - |
| 16-10-102-028-0000 | 4722 W HURON ST | Owned by City - | RS-3 | 28 AUSTIN | Unverified - | |
| 16-09-400-005-0000 | 5062 W LAKE ST | Owned by City - | PMD 9 | 28 AUSTIN | Partially Verified | 9/17/2003 - |
| 16-15-206-017-0000 16-13-412-017-0000 | 4119 W MONROE ST 2727 W POLK ST | Owned by City - | RT-4 RT-4 | 28 WEST GARFIELD PARK 28 EAST GARFIELD PARK | Verified Verified | 6/20/1997 - 5/25/1995 - |
| 16-15-218-022-0000 | 4158 W GLADYS AVE | Owned by City - Owned by City - | RT-4 | 28 WEST GARFIELD PARK | Verified | 9/17/2003 - |
| 16-09-400-002-0000 | 5108 W LAKE ST | Owned by City - | PMD 9 | 28 AUSTIN | Partially Verified | 12/18/2003 - |
| 16-13-328-027-0000 | 1136 S RICHMOND ST | Owned by City - | RT-4 | 28 NORTH LAWNDALE | Partially Verified | 8/31/1984 - |
| 16-13-102-014-0000 | 25 S WHIPPLE ST | Owned by City - | RT-4 | 28 EAST GARFIELD PARK | Unverified - | - |
| 16-13-102-024-0000 | 14 S SACRAMENTO BLVD | Owned by City - | RT-4 | 28 EAST GARFIELD PARK | Unverified - | = |
| 16-13-102-033-0000 | 32 S SACRAMENTO BLVD | Owned by City - | RT-4 | 28 EAST GARFIELD PARK | Unverified - | - |
| 16-13-330-024-0000 | 2846 W ROOSEVELT RD | Owned by City - | C1-3 | 28 NORTH LAWNDALE | Unverified - | - |
| 16-13-319-041-0000 | 912 S CALIFORNIA AVE | Owned by City - | C1-2 | 28 EAST GARFIELD PARK | Unverified - | = |
| 16-13-107-028-0000 | 3060 W FIFTH AVE | Owned by City - | RM-5 | 28 EAST GARFIELD PARK | Unverified - | - |
| 16-13-232-019-0000 16-13-101-028-0000 | 2538 W HARRISON ST 26 S WHIPPLE ST | Owned by City - Owned by City - | RT-4 RT-4 | 28 NEAR WEST SIDE 28 EAST GARFIELD PARK | Unverified - Unverified - | - |
| 16-13-328-026-0000 | 1132 S RICHMOND ST | Owned by City - | RT-4 | 28 NORTH LAWNDALE | Unverified - | |
| 16-13-102-010-0000 | 15 S WHIPPLE ST | Owned by City - | RT-4 | 28 EAST GARFIELD PARK | Unverified - | - - |
| 16-13-307-005-0000 | 2849 W FLOURNOY ST | Owned by City - | RT-4 | 28 EAST GARFIELD PARK | Unverified - | - |
| 16-13-307-006-0000 | 2845 W FLOURNOY ST | Owned by City - | RT-4 | 28 EAST GARFIELD PARK | Unverified - | - |
| 16-09-315-097-0000 | 131 N PINE AVE | Owned by City - | RT-4 | 28 AUSTIN | Verified | 10/5/2017 - |
| 16-15-206-031-0000 | 4138 W WILCOX ST | Owned by City - | RT-4 | 28 WEST GARFIELD PARK | Unverified - | - |
| 16-15-206-043-0000 | 4106 W WILCOX ST | Owned by City - | RT-4 | 28 WEST GARFIELD PARK | Unverified - | - |
| 16-14-108-003-0000 | 3933 W JACKSON BLVD | Owned by City - | RM-5 | 28 WEST GARFIELD PARK | Unverified - | - |
| 16-15-120-024-0000 | 325 S KILBOURN AVE | Owned by City - | RT-4 | 28 WEST GARFIELD PARK | Unverified - | = |
| 16-14-120-026-0000 16-15-129-005-0000 | 428 S CENTRAL PARK AVE 415 S KILBOURN AVE | Owned by City - | RS-3 RT-4 | 28 EAST GARFIELD PARK 28 WEST GARFIELD PARK | Unverified - | - |
| 16-13-114-004-0000 | 3059 W FIFTH AVE | Owned by City - Owned by City - | K1-4 C1-2 | 28 WEST GARFIELD PARK 28 EAST GARFIELD PARK | Unverified - Unverified - | - |
| 17-19-213-045-0000 | 1859 W HASTINGS ST | Owned by City - | PD 30 | 28 NEAR WEST SIDE | Verified | 10/14/1968 - |
| 16-11-410-030-0000 | 3440 W LAKE ST | Owned by City - | M1-3 | 28 EAST GARFIELD PARK | Unverified - | ,, -300 |
| 16-11-410-029-0000 | 3444 W LAKE ST | Owned by City - | M1-3 | 28 EAST GARFIELD PARK | Unverified - | - |
| 16-11-409-025-0000 | 3530 W LAKE ST | Owned by City - | M1-3 | 28 EAST GARFIELD PARK | Unverified - | - |
| 16-11-413-027-0000 | 3215 W MAYPOLE AVE | Owned by City - | RM-5 | 28 EAST GARFIELD PARK | Partially Verified | 8/6/1969 - |
| 16-11-411-012-0000 | 3333 W WALNUT ST | Owned by City - | RT-4 | 28 EAST GARFIELD PARK | Unverified - | - |
| 16-10-405-035-0000 | 4222 W LAKE ST | Owned by City - | PMD 9 | 28 WEST GARFIELD PARK | Unverified - | - |
| 16-11-306-009-0000 | 3862 W MAYPOLE AVE | Owned by City - | RM-5 | 28 WEST GARFIELD PARK | Unverified - | - |
| 16-11-411-063-0000 | 3342 W LAKE ST | Owned by City - | M1-3 | 28 EAST GARFIELD PARK | Unverified - | = |
| 16-11-411-065-0000 | 3336 W LAKE ST | Owned by City - | M1-3 | 28 EAST GARFIELD PARK | Unverified - | - |
| 16-09-402-009-0000 16-10-331-028-0000 | 4848 W LAKE ST 4430 W MADISON ST | Owned by City - Owned by City - | PMD 9 B3-2 | 28 AUSTIN 28 WEST GARFIELD PARK | Unverified - Unverified - | - |
| 16-10-331-028-0000 | 3322 W MAYPOLE AVE | Owned by City - | B3-2 RM-5 | 28 EAST GARFIELD PARK | Unverified - | - |
| 16-13-329-035-0000 | 2912 W ROOSEVELT RD | Owned by City - | C1-3 | 28 NORTH LAWNDALE | Verified | 1/12/1995 - |
| | | | | | | |
| | | | | | | |

| 16-15-113-019-0000 | 4640 W GLADYS AVE | Owned by City - | RS-3 | 28 AUSTIN | Unverified - | - |
|------------------------------------------|----------------------------------------------|------------------------------------|----------------|------------------------------------------------|------------------------------------------|----------------------------|
| 16-15-100-020-0000 | 4750 W MONROE ST | Owned by City - | RS-3 | 28 AUSTIN | Unverified - | Ē |
| 16-15-103-009-0000 | 4423 W MADISON ST | Owned by City - | B3-2 | 28 WEST GARFIELD PARK | Unverified - | Ē |
| 16-15-107-025-0000 16-11-415-012-0000 | 4458 W WILCOX ST 3321 W WARREN BLVD | Owned by City - Owned by City - | RT-4 RM-5 | 28 WEST GARFIELD PARK 28 EAST GARFIELD PARK | Unverified - Verified | 6/23/1999 - |
| 16-11-307-004-0000 | 3945 W MAYPOLE AVE | Owned by City - | B3-2 | 28 WEST GARFIELD PARK | Unverified - | -,, |
| 16-11-412-053-0000 | 3236 W MAYPOLE AVE | Owned by City - | RM-5 | 28 EAST GARFIELD PARK | Partially Verified | 7/9/2018 - |
| 16-11-305-025-0000 | 3936 W MAYPOLE AVE | Owned by City - | M1-2 | 28 WEST GARFIELD PARK | Unverified - | - |
| 16-11-400-001-0000 16-10-407-010-0000 | 353 N CENTRAL PARK AVE 4035 W CARROLL AVE | Owned by City - Owned by City - | RM-5 M1-2 | 28 EAST GARFIELD PARK 28 WEST GARFIELD PARK | Unverified - Unverified - | - |
| 16-10-405-010-0000 | 4235 W CARROLL AVE | Owned by City - | RS-3 | 28 WEST GARFIELD PARK | Unverified - | - |
| 16-10-405-013-0000 | 4229 W CARROLL AVE | Owned by City - | RS-3 | 28 WEST GARFIELD PARK | Unverified - | - |
| 16-10-405-019-0000 | 4213 W CARROLL AVE | Owned by City - | RS-3 | 28 WEST GARFIELD PARK | Unverified - | - |
| 16-10-401-027-0000 | 4238 W CARROLL AVE | Owned by City - | RS-3 | 28 WEST GARFIELD PARK | Unverified - | - |
| 16-10-401-035-0000 17-18-320-034-0000 | 4218 W CARROLL AVE 2130 W OGDEN AVE | Owned by City - Owned by City Y | RS-3 PD 30 | 28 WEST GARFIELD PARK 28 NEAR WEST SIDE | Unverified - Partially Verified - | - |
| 17-18-320-034-0000 | 2171 W BOWLER ST | Owned by City Y Owned by City Y | PD 30 | 28 NEAR WEST SIDE | Partially Verified - | |
| 16-11-411-016-0000 | 3325 W WALNUT ST | Owned by City - | RT-4 | 28 EAST GARFIELD PARK | Partially Verified | 3/24/1982 - |
| 16-24-207-007-0000 | 1245 S FAIRFIELD AVE | Owned by City - | RT-4 | 28 NORTH LAWNDALE | Verified | 10/3/1989 - |
| 16-11-408-065-0000 | 3300 W WALNUT ST | Owned by City - | RT-4 | 28 EAST GARFIELD PARK | Verified | 2/18/1986 - |
| 16-09-313-018-0000 16-12-324-046-0000 | 155 N LATROBE AVE 3535 W WASHINGTON BLVD | Owned by City - Owned by City - | RS-3 POS-1 | 28 AUSTIN 28 EAST GARFIELD PARK | Unverified - Verified | 7/29/1998 - |
| 16-12-324-046-0000 | 4607 W SUPERIOR ST | Owned by City - Owned by City - | M1-1 | 28 AUSTIN | Unverified - | 7/29/1998 - |
| 16-10-104-038-0000 | 4702 W ERIE ST | Owned by City - | RS-3 | 28 AUSTIN | Unverified - | - |
| 16-10-105-024-0000 | 4650 W ERIE ST | Owned by City - | M1-1 | 28 AUSTIN | Unverified - | - |
| 16-10-106-035-0000 | 601 N CICERO AVE | Owned by City - | B3-1 | 28 AUSTIN | Unverified - | - |
| 16-10-318-002-0000 | 167 N CICERO AVE | Owned by City - Owned by City - | B3-2 | 28 AUSTIN | Unverified - | - |
| 16-13-112-015-0000 16-15-203-029-0000 | 3150 W JACKSON BLVD 4024 W MONROE ST | Owned by City - | RM-5 RT-4 | 28 EAST GARFIELD PARK 28 WEST GARFIELD PARK | Unverified - Verified | 7/30/1979 - |
| 16-10-330-008-0000 | 4531 W WASHINGTON BLVD | Owned by City - | RT-4 | 28 WEST GARFIELD PARK | Verified | 3/19/1991 - |
| 16-13-323-011-0000 | 2834 W FILLMORE ST | Owned by City - | RT-4 | 28 NORTH LAWNDALE | Verified | 3/1/1973 - |
| 16-13-302-009-0000 | 2931 W HARRISON ST | Owned by City - | C1-2 | 28 EAST GARFIELD PARK | Unverified - | - |
| 16-13-217-036-0000 | 2610 W GLADYS AVE | Owned by City - | M1-3 | 28 EAST GARFIELD PARK | Unverified - | - |
| 16-13-323-024-0000 16-13-330-026-0000 | 1014 S CALIFORNIA AVE 2840 W ROOSEVELT RD | Owned by City - Owned by City - | C1-2 C1-3 | 28 NORTH LAWNDALE 28 NORTH LAWNDALE | Unverified - Verified | 7/31/1979 - |
| 16-13-328-022-0000 | 1122 S RICHMOND ST | Owned by City - | RT-4 | 28 NORTH LAWNDALE | Unverified - | 7/31/1979 - |
| 16-13-102-012-0000 | 21 S WHIPPLE ST | Owned by City - | RT-4 | 28 EAST GARFIELD PARK | Unverified - | - |
| 16-13-102-013-0000 | 23 S WHIPPLE ST | Owned by City - | RT-4 | 28 EAST GARFIELD PARK | Unverified - | - |
| 16-13-329-006-0000 | 1115 S RICHMOND ST | Owned by City - | RT-4 | 28 NORTH LAWNDALE | Unverified - | - |
| 16-15-220-025-0000 | 4350 W VAN BUREN ST | Owned by City - | RT-4 | 28 WEST GARFIELD PARK | Unverified - | Ē |
| 16-15-220-033-0000 16-15-132-020-0000 | 4332 W VAN BUREN ST 4452 W HARRISON ST | Owned by City - Owned by City - | RT-4 M1-2 | 28 WEST GARFIELD PARK 28 WEST GARFIELD PARK | Unverified - Unverified - | - |
| 16-15-132-048-0000 | 4442 W HARRISON ST | Owned by City - | C1-2 | 28 WEST GARFIELD PARK | Unverified - | - |
| 16-15-200-015-0000 | 4301 W MADISON ST | Owned by City - | B3-2 | 28 WEST GARFIELD PARK | Unverified - | = |
| 16-15-220-036-0000 | 4320 W VAN BUREN ST | Owned by City - | RT-4 | 28 WEST GARFIELD PARK | Unverified - | - |
| 16-15-222-024-0000 | 4154 W VAN BUREN ST | Owned by City - | RT-4 | 28 WEST GARFIELD PARK | Unverified - | - |
| 16-13-309-003-0000 16-15-203-021-0000 | 3055 W LEXINGTON ST 4046 W MONROE ST | Owned by City - Owned by City - | RT-4 RT-4 | 28 EAST GARFIELD PARK 28 WEST GARFIELD PARK | Unverified - Unverified - | - |
| 16-13-120-027-0000 | 3012 W VAN BUREN ST | Owned by City - | C1-3 | 28 EAST GARFIELD PARK | Unverified - | - |
| 16-10-103-035-0000 | 4624 W HURON ST | Owned by City - | M1-1 | 28 AUSTIN | Unverified - | - |
| 16-13-404-017-0000 | 2715 W FLOURNOY ST | Owned by City - | RT-4 | 28 EAST GARFIELD PARK | Unverified - | - |
| 16-14-401-060-0000 | 4401 W HARRISON ST | Owned by City - | RT-4 | 28 WEST GARFIELD PARK | Unverified - | - |
| 16-13-303-022-0000 16-15-218-024-0000 | 2858 W FLOURNOY ST 4150 W GLADYS AVE | Owned by City - Owned by City - | RT-4 RT-4 | 28 EAST GARFIELD PARK 28 WEST GARFIELD PARK | Unverified - Unverified - | - |
| 17-19-213-020-0000 | 1809 W HASTINGS ST | Owned by City - | PD 30 | 28 NEAR WEST SIDE | Verified | 5/2/1973 - |
| 16-14-105-028-0000 | 148 S HAMLIN BLVD | Owned by City - | RM-5 | 28 WEST GARFIELD PARK | Verified | 4/15/1976 - |
| 16-14-208-008-0000 | 3527 W ADAMS ST | Owned by City - | RT-4 | 28 EAST GARFIELD PARK | Verified | 11/9/1989 - |
| 16-13-331-030-0000 | 1140 S CALIFORNIA AVE | Owned by City - | C1-2 | 28 NORTH LAWNDALE | Verified | 10/7/1988 - |
| 16-11-411-069-0000 16-10-411-027-0000 | 3318 W LAKE ST 4026 W MAYPOLE AVE | Owned by City - Owned by City - | M1-3 RT-4 | 28 EAST GARFIELD PARK 28 WEST GARFIELD PARK | Verified Partially Verified | 7/21/1999 - 3/20/1973 - |
| 16-11-410-033-0000 | 3434 W LAKE ST | Owned by City - | M1-3 | 28 EAST GARFIELD PARK | Unverified - | 3/20/19/3 - |
| 16-11-411-011-0000 | 3335 W WALNUT ST | Owned by City - | RT-4 | 28 EAST GARFIELD PARK | Unverified - | - |
| 16-11-407-025-0000 | 3401 W FULTON BLVD | Owned by City - | RT-4 | 28 EAST GARFIELD PARK | Partially Verified | 5/9/1978 - |
| 16-10-405-039-0000 | 4210 W LAKE ST | Owned by City - | PMD 9 | 28 WEST GARFIELD PARK | Unverified - | - |
| 16-10-405-034-0000 | 4232 W LAKE ST 3238 W MAYPOLE AVE | Owned by City - Owned by City - | PMD 9 RM-5 | 28 WEST GARFIELD PARK | Unverified - Partially Verified | 2/7/1969 - |
| 16-11-412-052-0000 16-11-411-076-0000 | 3210 W LAKE ST | Owned by City - | C1-3 | 28 EAST GARFIELD PARK 28 EAST GARFIELD PARK | Unverified - | 2/1/1909 - |
| 16-13-107-038-0000 | 3132 W FIFTH AVE | Owned by City - | C1-3 | 28 EAST GARFIELD PARK | Verified | 6/12/2001 - |
| 16-13-107-047-0000 | 3110 W FIFTH AVE | Owned by City - | C1-3 | 28 EAST GARFIELD PARK | Unverified - | - |
| 16-15-115-030-0000 | 4440 W JACKSON BLVD | Owned by City - | RT-4 | 28 WEST GARFIELD PARK | Unverified - | - |
| 16-15-100-018-0000 16-16-207-023-0000 | 4756 W MONROE ST 5030 W QUINCY ST | Owned by City - | B3-2 RT-4 | 28 AUSTIN 28 AUSTIN | Unverified - Unverified - | - |
| 16-11-415-021-0000 | 3251 W WARREN BLVD | Owned by City - Owned by City - | RM-5 | 28 EAST GARFIELD PARK | Verified | 6/23/1999 - |
| 16-11-310-044-0000 | 3812 W WASHINGTON BLVD | Owned by City - | RM-5 | 28 WEST GARFIELD PARK | Unverified - | - |
| 16-11-310-020-0000 | 128 N HAMLIN BLVD | Owned by City - | RM-6 | 28 WEST GARFIELD PARK | Partially Verified | 6/18/1980 - |
| 16-10-420-044-0000 | 4111 W WEST END AVE | Owned by City - | RT-4 | 28 WEST GARFIELD PARK | Partially Verified | 1/29/1975 - |
| 16-11-308-025-0000 16-11-412-050-0000 | 3850 W WEST END AVE 3242 W MAYPOLE AVE | Owned by City - Owned by City - | RM-5 RM-5 | 28 WEST GARFIELD PARK 28 EAST GARFIELD PARK | Partially Verified Partially Verified | 6/18/1980 - 7/9/2018 - |
| 16-24-207-032-0000 | 2720 W 14TH ST | Owned by City - | PD 49 | 28 NORTH LAWNDALE | Unverified - | |
| 16-10-406-017-0000 | 4119 W CARROLL AVE | Owned by City - | RS-3 | 28 WEST GARFIELD PARK | Unverified - | = |
| 16-10-405-002-0000 | 4257 W CARROLL AVE | Owned by City - | RS-3 | 28 WEST GARFIELD PARK | Unverified - | - |
| 16-10-405-024-0000 | 4201 W CARROLL AVE | Owned by City - | RS-3 | 28 WEST GARFIELD PARK | Unverified - | - |
| 16-10-402-023-0000 16-10-403-020-0000 | 4136 W CARROLL AVE 4048 W CARROLL AVE | Owned by City - Owned by City - | RS-3 RS-3 | 28 WEST GARFIELD PARK 28 WEST GARFIELD PARK | Unverified - Unverified - | |
| 16-11-402-007-0000 | 3348 W CARROLL AVE | Owned by City - | M1-2 | 28 EAST GARFIELD PARK | Partially Verified | 11/9/1989 - |
| 17-19-213-007-0000 | 1841 W HASTINGS ST | Owned by City - | PD 30 | 28 NEAR WEST SIDE | Verified | 8/6/1969 - |
| 16-10-422-011-0000 | 4350 W MADISON ST | Owned by City - | B3-2 | 28 WEST GARFIELD PARK | Unverified - | Ē |
| 16-24-207-035-0000 | 1353 S FAIRFIELD AVE | Owned by City - | PD 49 PD 30 | 28 NORTH LAWNDALE | Unverified - Partially Verified - | - |
| 17-18-320-044-0000 16-10-331-012-0000 | 2144 W OGDEN AVE 4423 W WASHINGTON BLVD | Owned by City Y Owned by City - | PD 30 RT-4 | 28 NEAR WEST SIDE 28 WEST GARFIELD PARK | Partially Verified - Verified | 11/17/1999 - |
| 16-24-201-004-0000 | 2713 W ROOSEVELT RD | Owned by City - | C2-2 | 28 NORTH LAWNDALE | Verified | 5/3/1988 - |
| 17-17-325-007-0000 | 1439 W TAYLOR ST | Owned by City - | B3-2 | 28 NEAR WEST SIDE | Verified | 2/14/1987 - |
| 16-09-424-001-0000 | 4857 W WEST END AVE | Owned by City - | RT-4 | 28 AUSTIN | Unverified - | - |
| 16-09-424-005-0000 | 4941 W WEST END AVE | Owned by City - | RT-4 | 28 AUSTIN | Unverified - | |
| 16-13-107-039-0000 16-11-305-024-0000 | 3130 W FIFTH AVE 3938 W MAYPOLE AVE | Owned by City - Owned by City - | C1-3 M1-2 | 28 EAST GARFIELD PARK 28 WEST GARFIELD PARK | Verified Partially Verified - | 6/11/2006 - |
| 16-13-112-011-0000 | 217 S KEDZIE AVE | Owned by City - | RM-5 | 28 EAST GARFIELD PARK | Unverified - | - - |
| 16-09-405-020-0000 | 4819 W LAKE ST | Owned by City - | C1-2 | 28 AUSTIN | Unverified - | ē |
| 16-15-217-038-0000 | 4218 W GLADYS AVE | Owned by City - | RT-4 | 28 WEST GARFIELD PARK | Verified | 3/26/1991 - |
| 16-11-411-051-0000 16-09-324-013-0000 | 3209 W WALNUT ST 33 N LATROBE AVE | Owned by City - Owned by City - | B3-2 RT-4 | 28 EAST GARFIELD PARK 28 AUSTIN | Verified Unverified - | 3/24/1982 - |
| 79-03-354-013-0000 | 33 IN EATTHODE AVE | Switca by City - | 11.174 | 25 AOSTIN | Silvernieu - | - |

| 16-13-235-007-0000 16-13-102-031-0000 16-13-217-026-0000 | | | | | | |
|---------------------------------------------------------------------------------------------------------------------------------------------------------------------------------------------------------------------------------------------------------------------------------------------------------------------------------------------------------------------------------------------------------------------------------------------------------------------------------------------------------------------------------------------------------------------------------------------------------------------------------------------------------------------------------------------------------------------------------------------------------------------------------------------------------------------------------------------------------------------------------------------------------------------------------------------------------------------------------------------------------------------------------------------------------------------------------------------------------------------------------------------------------------------------------------------------------------------------------------------------------------------------------------------------------|--------------------------------------------------------------------------------------------------------------------------------------------------------------------------------------------------------------------------------------------------------------------------------------------------------------------------------------------------------------------------------------------------------------------------------------------------------------------------------------------------------------------------------------------------------------------------------------------------------------------------------------------------------------------------------------------------------------------------------------------------------------------------------------------------------------------------------------------------------------------------------------------------------------------------------------------------------------------------------------------------------------------------------------------------------------------------------------------------------------------------------------------------------------------------------------------------------------------------------------------------------------------------------------------------------------------------------------------------------------------------------------------------------------------------------------------------------------------------------------------------------------------------------------------------------------------------------------------------------------------------------------------------------------------------------------------------------------------------------------------------------------------------------------------------------------------------------------------------------------------------------------------------------------------------------------------------------------------------------------------------------------------------------------------------------------------------------------------------------------------------------|---------------------------------------------------------------------------------------------------------------------------------------------------------------------------------------------------------------------------------------------------------------------------------------------------------------------------------------------------------------------------------------------------------------------------------------------------------------------------------------------------------------------------------------------------------------------------------------------------------------------------------------------------------------------------------------------------------------------------------------------------------------------------------------------------------------------------------------------------------------------------------------------------------------------------------------------------------------------------------------------------------------------------------------------------------------------------------------------------------------------------------------------------------------------------------------------------------------------------------------------------------------------------------------------------------------------------------|------------------------------------------------------------------------------------------------------------------------------------------------------------------|--------------------------------------------------------------------------------------------------------------------------------------------------------------------------------------------------------------------------------------------------------------------------------------------------------------------------------------------------------------------------------------------------------------------------------------------------------------------------------------------------------------------------------------------------------------------------------------------------------------------------------------------------------------------------------------------------------------------------------------------------------------------------------------------------------------------------------------------------------------------------------------------------------------------------------------------------------------------------------------------------------------------------------------------------------------------------------------------------------------------------------------------------------------------------------------------------------------------------------------------------------------------------------------------------------------------------------------------------------------------------------------------------------------------------------------------------------------------------------------------------------------------------------------------------------------------------------------------------------------------------------------------------------------------------------------------------------------------------------------------------------------------------------------------------------------------------------------------------------------------------------------------------------------------------------------------------------------------------------------------------------------------------------------------------------------------------------------------------------------------------------|------------------------------------------------------------------------------------------------------------------------------------------------------------------------------------------------------------------------------------------------------------------------------------------------------------------------------------------------------------------------------------------------------------------------------------------------------------------------------------------------------------------------------------------------------------------------------------------------------------------------------------------------------------------------------------------------------------------------------------------------------------------------------------------------------------------------------------------------------------------------------|--------------|
| 16-13-217-026-0000 | 515 S CALIFORNIA AVE | Owned by City - | B3-3 | 28 EAST GARFIELD PARK | Unverified | = = |
| | 28 S SACRAMENTO BLVD | Owned by City - | RT-4 | 28 EAST GARFIELD PARK | Unverified | - |
| 46 43 336 030 0000 | 2644 W GLADYS AVE | Owned by City - | M1-3 | 28 EAST GARFIELD PARK | Unverified | - |
| 16-13-326-039-0000 | 3046 W ROOSEVELT RD | Owned by City - | C1-3 | 28 NORTH LAWNDALE | Unverified | - |
| 16-13-327-002-0000 | 1105 S WHIPPLE ST | Owned by City - | RT-4 | 28 NORTH LAWNDALE | Unverified | _ |
| 16-13-107-018-0000 | 3129 W MONROE ST | Owned by City - | RM-5 | 28 EAST GARFIELD PARK | Unverified | |
| 16-13-107-052-0000 | 3074 W FIFTH AVE | Owned by City - | C1-3 | 28 EAST GARFIELD PARK | Unverified | |
| 16-13-107-052-0000 | | | | | | |
| | 3074 W FIFTH AVE | Owned by City | C1-3 | 28 EAST GARFIELD PARK | Unverified | - |
| 16-13-101-004-0000 | 3033 W MADISON ST | Owned by City - | B3-3 | 28 EAST GARFIELD PARK | Unverified | - |
| 16-15-132-050-0000 | 4430 W HARRISON ST | Owned by City - | C1-2 | 28 WEST GARFIELD PARK | Unverified | - |
| 16-15-223-027-0000 | 4046 W VAN BUREN ST | Owned by City - | RT-4 | 28 WEST GARFIELD PARK | Unverified | - |
| 16-13-404-013-0000 | 2725 W FLOURNOY ST | Owned by City - | RT-4 | 28 EAST GARFIELD PARK | Unverified | - |
| 16-14-106-011-0000 | 3901 W ADAMS ST | Owned by City - | RM-5 | 28 WEST GARFIELD PARK | Unverified | - |
| 16-15-210-037-0000 | 4118 W ADAMS ST | Owned by City - | RT-4 | 28 WEST GARFIELD PARK | Unverified | _ |
| 16-15-214-024-0000 | 4156 W JACKSON BLVD | Owned by City - | RT-4 | 28 WEST GARFIELD PARK | Unverified | |
| | 4328 W GLADYS AVE | | | | | |
| 16-15-216-033-0000 | | Owned by City - | RT-4 | 28 WEST GARFIELD PARK | Unverified | - |
| 16-13-303-026-0000 | 2848 W FLOURNOY ST | Owned by City - | RT-4 | 28 EAST GARFIELD PARK | Unverified | - |
| 16-15-120-034-0000 | 4424 W GLADYS AVE | Owned by City - | RT-4 | 28 WEST GARFIELD PARK | Unverified | - |
| 16-15-123-019-0000 | 4534 W VAN BUREN ST | Owned by City - | RT-4 | 28 WEST GARFIELD PARK | Unverified | - |
| 16-15-124-044-0000 | 352 S KOSTNER AVE | Owned by City - | RT-4 | 28 WEST GARFIELD PARK | Unverified | _ |
| 16-13-114-005-0000 | 3057 W FIFTH AVE | Owned by City - | C1-2 | 28 EAST GARFIELD PARK | Unverified | |
| 17-19-213-008-0000 | 1837 W HASTINGS ST | Owned by City - | PD 30 | 28 NEAR WEST SIDE | Verified | 2/7/1969 - |
| | | | | | | |
| 16-10-410-023-0000 | 357 N KARLOV AVE | Owned by City - | RS-3 | 28 WEST GARFIELD PARK | Partially Verified | 5/9/1978 - |
| 16-10-409-028-0000 | 4212 W MAYPOLE AVE | Owned by City - | RT-4 | 28 WEST GARFIELD PARK | Partially Verified | 9/25/1972 - |
| 16-11-410-036-0000 | 3416 W LAKE ST | Owned by City - | M1-3 | 28 EAST GARFIELD PARK | Unverified | - |
| 16-11-410-031-0000 | 3438 W LAKE ST | Owned by City - | M1-3 | 28 EAST GARFIELD PARK | Unverified | - |
| 16-10-411-002-0000 | 4049 W LAKE ST | Owned by City - | PMD 9 | 28 WEST GARFIELD PARK | Unverified | - |
| 16-11-410-016-0000 | 3423 W WALNUT ST | Owned by City - | RT-4 | 28 EAST GARFIELD PARK | Unverified | _ |
| 16-10-406-032-0000 | 4136 W LAKE ST | Owned by City - | PMD 9 | 28 WEST GARFIELD PARK | Verified | 4/2/1984 - |
| 16-10-405-040-0000 | 4208 W LAKE ST | | PMD 9 | 28 WEST GARFIELD PARK | Unverified | 4/2/1304 |
| | | | | | | - |
| 16-11-402-034-0000 | 3236 W CARROLL AVE | Owned by City - | M1-2 | 28 EAST GARFIELD PARK | Unverified | - |
| 16-11-310-008-0000 | 3845 W WEST END AVE | Owned by City - | RM-5 | 28 WEST GARFIELD PARK | Partially Verified | 10/3/1985 - |
| 16-11-412-034-0000 | 3332 W MAYPOLE AVE | Owned by City - | RM-5 | 28 EAST GARFIELD PARK | Unverified | |
| 16-11-408-066-0000 | 3264 W WALNUT ST | Owned by City - | RT-4 | 28 EAST GARFIELD PARK | Unverified | |
| 16-10-405-042-0000 | 4204 W LAKE ST | Owned by City - | PMD 9 | 28 WEST GARFIELD PARK | Unverified | _ |
| | 3346 W CARROLL AVE | | | 28 EAST GARFIELD PARK | | - |
| 16-11-402-008-0000 | | Owned by City - | M1-2 | | Unverified | |
| 16-13-329-033-0000 | 2918 W ROOSEVELT RD | Owned by City - | C1-3 | 28 NORTH LAWNDALE | Verified | 11/30/1999 - |
| 16-13-329-037-0000 | 2908 W ROOSEVELT RD | Owned by City - | C1-3 | 28 NORTH LAWNDALE | Verified | 10/25/1999 - |
| 16-11-305-021-0000 | 3944 W MAYPOLE AVE | Owned by City - | M1-2 | 28 WEST GARFIELD PARK | Unverified | - |
| 16-24-209-046-0000 | 2606 W OGDEN AVE | Owned by City - | PD 1430 | 28 NORTH LAWNDALE | Partially Verified | _ |
| 16-15-113-004-0000 | 4647 W JACKSON BLVD | Owned by City - | RS-3 | 28 AUSTIN | Unverified | |
| | | | | 28 WEST GARFIELD PARK | | |
| 16-15-115-008-0000 | 4441 W ADAMS ST | Owned by City - | RT-4 | | Unverified | - |
| 16-15-101-020-0000 | 4634 W MONROE ST | Owned by City - | RS-3 | 28 AUSTIN | Unverified | - |
| 16-16-202-048-0000 | 16 S CICERO AVE | Owned by City - | B3-2 | 28 AUSTIN | Unverified | - |
| 16-15-106-016-0000 | 4507 W MONROE ST | Owned by City - | RT-4 | 28 WEST GARFIELD PARK | Unverified | |
| 16-15-500-016-0000 | 614 S KILBOURN AVE | Owned by City - | M1-2 | 28 WEST GARFIELD PARK | Unverified | _ |
| 16-15-103-003-0000 | 4453 W MADISON ST | Owned by City - | B3-2 | 28 WEST GARFIELD PARK | Verified | 12/6/1979 - |
| | 4008 W MADISON ST | | B1-3 | 28 WEST GARFIELD PARK | Unverified | 12/0/13/3 |
| 16-10-425-029-0000 | | Owned by City - | | | | |
| 16-11-415-016-0000 | 3301 W WARREN BLVD | Owned by City - | RM-5 | 28 EAST GARFIELD PARK | Verified | 8/20/1981 - |
| 16-11-310-007-0000 | 3849 W WEST END AVE | Owned by City - | RM-5 | 28 WEST GARFIELD PARK | Partially Verified | 10/3/1985 - |
| 16-11-308-023-0000 | 3854 W WEST END AVE | Owned by City - | RM-5 | 28 WEST GARFIELD PARK | Verified | 11/5/1999 - |
| 16-10-414-021-0000 | 4205 W MAYPOLE AVE | Owned by City - | RT-4 | 28 WEST GARFIELD PARK | Unverified | - |
| 16-10-416-023-0000 | 212 N KEYSTONE AVE | Owned by City - | RT-4 | 28 WEST GARFIELD PARK | Verified | 3/13/2018 - |
| 16-10-406-001-0000 | 4159 W CARROLL AVE | Owned by City - | RS-3 | 28 WEST GARFIELD PARK | Unverified | -,, |
| | | | | | | |
| 16-10-407-004-0000 | 4051 W CARROLL AVE | Owned by City - | RS-3 | 28 WEST GARFIELD PARK | Unverified | - |
| 16-10-405-003-0000 | 4255 W CARROLL AVE | Owned by City - | RS-3 | 28 WEST GARFIELD PARK | Unverified | - |
| 16-10-405-015-0000 | 4225 W CARROLL AVE | Owned by City - | RS-3 | 28 WEST GARFIELD PARK | t to a constitue of | |
| 46 40 403 030 0000 | | Owned by City - | | 20 WEST GARTIELD FARK | Unverified | - |
| 16-10-402-030-0000 | 4118 W CARROLL AVE | | RS-3 | 28 WEST GARFIELD PARK | Unverified | |
| 17-18-320-067-0000 | 4118 W CARROLL AVE 2128 W OGDEN AVE | Owned by City - | | 28 WEST GARFIELD PARK | Unverified | |
| 17-18-320-067-0000 | 2128 W OGDEN AVE | Owned by City - Owned by City Y | PD 30 | 28 WEST GARFIELD PARK 28 NEAR WEST SIDE | Unverified Partially Verified | |
| 17-18-320-067-0000 17-18-320-030-0000 | 2128 W OGDEN AVE 2126 W OGDEN AVE | Owned by City - Owned by City Y Owned by City Y | PD 30 PD 30 | 28 WEST GARFIELD PARK 28 NEAR WEST SIDE 28 NEAR WEST SIDE | Unverified Partially Verified Partially Verified | |
| 17-18-320-067-0000 17-18-320-030-0000 17-18-320-039-0000 | 2128 W OGDEN AVE 2126 W OGDEN AVE 2134 W OGDEN AVE | Owned by City - Owned by City Y Owned by City Y Owned by City Y | PD 30 PD 30 PD 30 | 28 WEST GARFIELD PARK 28 NEAR WEST SIDE 28 NEAR WEST SIDE 28 NEAR WEST SIDE | Unverified Partially Verified Partially Verified Partially Verified | |
| 17-18-320-067-0000 17-18-320-030-0000 17-18-320-039-0000 16-10-403-017-0000 | 2128 W OGDEN AVE 2126 W OGDEN AVE 2134 W OGDEN AVE 4054 W CARROLL AVE | Owned by City - Owned by City Y Owned by City Y Owned by City Y Owned by City - | PD 30 PD 30 PD 30 RS-3 | 28 WEST GARFIELD PARK 28 NEAR WEST SIDE 28 NEAR WEST SIDE 28 NEAR WEST SIDE 28 WEST GARFIELD PARK | Unverified Partially Verified Partially Verified Partially Verified Verified | |
| 17-18-320-067-0000 17-18-320-030-0000 17-18-320-039-0000 | 2128 W OGDEN AVE 2126 W OGDEN AVE 2134 W OGDEN AVE 4054 W CARROLL AVE 44 N LATROBE AVE | Owned by City - Owned by City Y Owned by City Y Owned by City Y Owned by City - Owned by City - | PD 30 PD 30 PD 30 RS-3 RS-3 | 28 WEST GARFIELD PARK 28 NEAR WEST SIDE 28 NEAR WEST SIDE 28 NEAR WEST SIDE | Unverified Partially Verified Partially Verified Partially Verified Verified Verified | |
| 17-18-320-067-0000 17-18-320-030-0000 17-18-320-039-0000 16-10-403-017-0000 | 2128 W OGDEN AVE 2126 W OGDEN AVE 2134 W OGDEN AVE 4054 W CARROLL AVE | Owned by City - Owned by City Y Owned by City Y Owned by City Y Owned by City - | PD 30 PD 30 PD 30 RS-3 | 28 WEST GARFIELD PARK 28 NEAR WEST SIDE 28 NEAR WEST SIDE 28 NEAR WEST SIDE 28 WEST GARFIELD PARK | Unverified Partially Verified Partially Verified Partially Verified Verified | |
| 17-18-320-067-0000 17-18-320-030-0000 17-18-320-039-0000 16-10-403-017-0000 16-09-323-022-0000 | 2128 W OGDEN AVE 2126 W OGDEN AVE 2134 W OGDEN AVE 4054 W CARROLL AVE 44 N LATROBE AVE | Owned by City - Owned by City Y Owned by City Y Owned by City Y Owned by City - Owned by City - | PD 30 PD 30 PD 30 RS-3 RS-3 | 28 WEST GARFIELD PARK 28 NEAR WEST SIDE 28 NEAR WEST SIDE 28 NEAR WEST SIDE 28 WEST GARFIELD PARK 28 AUSTIN | Unverified Partially Verified Partially Verified Partially Verified Verified Verified | |
| 17-18-320-067-0000 17-18-320-030-0000 17-18-320-039-0000 16-10-403-017-0000 16-09-323-022-0000 16-09-313-004-0000 16-09-416-023-0000 | 2128 W OGDEN AVE 2126 W OGDEN AVE 2134 W OGDEN AVE 4054 W CARROLL AVE 44 N LATROBE AVE 223 N LATROBE AVE 152 N LAPORTE AVE | Owned by City - Owned by City Y Owned by City Y Owned by City Y Owned by City - | PD 30 PD 30 PD 30 RS-3 RS-3 RS-3 RT-4 | 28 WEST GARFIELD PARK 28 NEAR WEST SIDE 28 NEAR WEST SIDE 28 NEAR WEST SIDE 28 WEST GARFIELD PARK 28 AUSTIN 28 AUSTIN 28 AUSTIN | Unverified Partially Verified Partially Verified Partially Verified Verified Verified Unverified Unverified | |
| 17-18-320-067-0000 17-18-320-030-0000 17-18-320-039-0000 16-10-403-017-0000 16-09-323-022-0000 16-09-313-004-0000 16-09-416-023-0000 16-10-100-036-0000 | 2128 W OGDEN AVE 2126 W OGDEN AVE 2134 W OGDEN AVE 4054 W CARROLL AVE 44 N LATROBE AVE 223 N LATROBE AVE 152 N LAPORTE AVE 4700 W SUPERIOR ST | Owned by City - Owned by City Y Owned by City Y Owned by City - | PD 30 PD 30 PD 30 RS-3 RS-3 RS-3 RT-4 RS-3 | 28 WEST GARFIELD PARK 28 NEAR WEST SIDE 28 NEAR WEST SIDE 28 NEAR WEST SIDE 28 WEST GARFIELD PARK 28 AUSTIN 28 AUSTIN 28 AUSTIN 28 AUSTIN 28 AUSTIN | Unverified Partially Verified Partially Verified Partially Verified Verified Verified Unverified Unverified Unverified | |
| 17-18-320-067-0000 17-18-320-030-0000 15-18-320-039-0000 16-10-403-017-0000 16-09-323-022-0000 16-09-313-004-0000 16-10-100-036-0000 16-10-105-001-0000 | 2128 W OGDEN AVE 2126 W OGDEN AVE 2134 W OGDEN AVE 4054 W CARROLL AVE 44 N LATROBE AVE 223 N LATROBE AVE 152 N LAPORTE AVE 4700 W SUPERIOR ST 4655 W HURON ST | Owned by City - Owned by City Y Owned by City Y Owned by City Y Owned by City - | PD 30 PD 30 PD 30 RS-3 RS-3 RS-3 RT-4 RS-3 M1-1 | 28 WEST GARFIELD PARK 28 NEAR WEST SIDE 28 NEAR WEST SIDE 28 NEAR WEST SIDE 28 WEST GARRIELD PARK 28 AUSTIN | Unverified Partially Verified Partially Verified Partially Verified Verified Verified Unverified Unverified Unverified Unverified Unverified Unverified | |
| 17-18-320-067-0000 17-18-320-030-0000 17-18-320-039-0000 16-10-403-017-0000 16-09-323-022-0000 16-09-313-004-0000 16-09-416-023-0000 16-10-100-036-0000 16-10-100-0010000 16-10-106-009-0000 | 2128 W OGDEN AVE 2126 W OGDEN AVE 2134 W OGDEN AVE 4054 W CARROLL AVE 44 N LATROBE AVE 223 N LATROBE AVE 152 N LAPORTE AVE 4700 W SUPERIOR ST 4655 W HURON ST 4735 W ERIE ST | Owned by City - Owned by City Y Owned by City Y Owned by City Y Owned by City - | PD 30 PD 30 PD 30 RS-3 RS-3 RS-3 RT-4 RS-3 M1-1 RS-3 | 28 WEST GARFIELD PARK 28 NEAR WEST SIDE 28 NEAR WEST SIDE 28 NEAR WEST SIDE 28 WEST GARFIELD PARK 28 AUSTIN | Unverified Partially Verified Partially Verified Partially Verified Verified Verified Unverified Unverified Unverified Unverified Unverified Unverified Unverified | |
| 17-18-320-067-0000 17-18-320-030-0000 17-18-320-039-0000 16-10-403-017-0000 16-09-323-022-0000 16-09-313-004-0000 16-10-100-036-0000 16-10-105-001-00000 16-10-106-009-0000 16-10-106-009-0000 | 2128 W OGDEN AVE 2126 W OGDEN AVE 2134 W OGDEN AVE 4054 W CARROLL AVE 44 N LATROBE AVE 223 N LATROBE AVE 152 N LAPORTE AVE 4700 W SUPERIOR ST 4655 W HURON ST 4735 W ERIE ST 4733 W ERIE ST | Owned by City - Owned by City Y Owned by City Y Owned by City Y Owned by City - | PD 30 PD 30 PD 30 RS-3 RS-3 RS-3 RT-4 RS-3 M1-1 RS-3 RS-3 | 28 WEST GARFIELD PARK 28 NEAR WEST SIDE 28 NEAR WEST SIDE 28 NEAR WEST SIDE 28 WEST GARFIELD PARK 28 AUSTIN | Unverified Partially Verified Partially Verified Partially Verified Verified Verified Unverified Unverified Unverified Unverified Unverified Unverified Unverified Unverified | |
| 17-18-320-067-0000 17-18-320-030-0000 17-18-320-039-0000 16-10-403-017-0000 16-09-323-022-0000 16-09-313-004-0000 16-09-416-023-0000 16-10-100-036-0000 16-10-106-009-0000 16-10-106-010-0000 16-10-18-001-00000 16-10-18-001-00000 | 2128 W OGDEN AVE 2126 W OGDEN AVE 2134 W OGDEN AVE 4054 W CARROLL AVE 44 N LATROBE AVE 223 N LATROBE AVE 152 N LAPORTE AVE 4700 W SUPERIOR ST 4735 W ERIE ST 4733 W ERIE ST 173 N CICERO AVE | Owned by City V Owned by City Y Owned by City Y Owned by City Y Owned by City - | PD 30 PD 30 PD 30 RS-3 RS-3 RT-4 RS-3 M1-1 RS-3 RS-3 B3-2 | 28 WEST GARFIELD PARK 28 NEAR WEST SIDE 28 NEAR WEST SIDE 28 NEAR WEST SIDE 28 WEST GARRIELD PARK 28 AUSTIN | Unverified Partially Verified Partially Verified Partially Verified Verified Verified Unverified Unverified Unverified Unverified Unverified Unverified Unverified Unverified Unverified | 4/11/2003 |
| 17-18-320-067-0000 17-18-320-030-0000 17-18-320-039-0000 16-10-403-017-0000 16-09-323-022-0000 16-09-313-004-0000 16-10-100-036-0000 16-10-100-036-0000 16-10-106-010-0000 16-10-106-010-0000 16-10-106-010-0000 16-10-108-010-0000 16-10-38-001-00000 16-13-404-027-0000 | 2128 W OGDEN AVE 2126 W OGDEN AVE 2134 W OGDEN AVE 4054 W CARROLL AVE 44 N LATROBE AVE 223 N LATROBE AVE 152 N LAPORTE AVE 4700 W SUPERIOR ST 4655 W HURON ST 4735 W ERIE ST 179 N CICERO AVE 2738 W LEXINGTON ST | Owned by City Y Owned by City Y Owned by City Y Owned by City Y Owned by City - | PD 30 PD 30 PD 30 RS-3 RS-3 RT-4 RS-3 M1-1 RS-3 RS-3 RT-4 | 28 WEST GARFIELD PARK 28 NEAR WEST SIDE 28 NEAR WEST SIDE 28 NEAR WEST SIDE 28 WEST GARFIELD PARK 28 AUSTIN | Unverified Partially Verified Partially Verified Partially Verified Verified Verified Unverified Verified Verified | 4/11/2003 |
| 17-18-320-067-0000 17-18-320-030-0000 17-18-320-039-0000 16-10-403-017-0000 16-09-323-022-0000 16-09-313-004-0000 16-09-416-023-0000 16-10-100-036-0000 16-10-106-009-0000 16-10-106-010-0000 16-10-18-001-00000 16-10-18-001-00000 | 2128 W OGDEN AVE 2126 W OGDEN AVE 2134 W OGDEN AVE 4054 W CARROLL AVE 44 N LATROBE AVE 223 N LATROBE AVE 152 N LAPORTE AVE 4700 W SUPERIOR ST 4735 W ERIE ST 4733 W ERIE ST 173 N CICERO AVE | Owned by City V Owned by City Y Owned by City Y Owned by City Y Owned by City - | PD 30 PD 30 PD 30 RS-3 RS-3 RT-4 RS-3 M1-1 RS-3 RS-3 B3-2 | 28 WEST GARFIELD PARK 28 NEAR WEST SIDE 28 NEAR WEST SIDE 28 NEAR WEST SIDE 28 WEST GARRIELD PARK 28 AUSTIN | Unverified Partially Verified Partially Verified Partially Verified Verified Verified Unverified Unverified Unverified Unverified Unverified Unverified Unverified Unverified Unverified | 4/11/2003 |
| 17-18-320-067-0000 17-18-320-030-0000 17-18-320-039-0000 16-10-403-017-0000 16-09-323-022-0000 16-09-313-004-0000 16-10-100-036-0000 16-10-100-036-0000 16-10-106-010-0000 16-10-106-010-0000 16-10-106-010-0000 16-10-108-010-0000 16-10-38-001-00000 16-13-404-027-0000 | 2128 W OGDEN AVE 2126 W OGDEN AVE 2134 W OGDEN AVE 4054 W CARROLL AVE 44 N LATROBE AVE 223 N LATROBE AVE 152 N LAPORTE AVE 4700 W SUPERIOR ST 4655 W HURON ST 4735 W ERIE ST 179 N CICERO AVE 2738 W LEXINGTON ST | Owned by City Y Owned by City Y Owned by City Y Owned by City Y Owned by City - | PD 30 PD 30 PD 30 RS-3 RS-3 RT-4 RS-3 M1-1 RS-3 RS-3 RT-4 | 28 WEST GARFIELD PARK 28 NEAR WEST SIDE 28 NEAR WEST SIDE 28 NEAR WEST SIDE 28 WEST GARFIELD PARK 28 AUSTIN | Unverified Partially Verified Partially Verified Partially Verified Verified Verified Unverified Verified Verified | 4/11/2003 |
| 17-18-320-067-0000 17-18-320-030-0000 17-18-320-039-0000 16-10-403-017-0000 16-09-323-022-0000 16-09-313-004-0000 16-09-416-023-0000 16-10-100-036-0000 16-10-106-010-0000 16-10-118-001-00000 16-13-3404-027-0000 16-13-326-006-0000 | 2128 W OGDEN AVE 2126 W OGDEN AVE 2134 W OGDEN AVE 4054 W CARROLL AVE 44 N LATROBE AVE 223 N LATROBE AVE 152 N LAPORTE AVE 4700 W SUPERIOR ST 4755 W ERIE ST 4733 W ERIE ST 179 N CICERO AVE 2738 W LEXINGTON ST 3530 W ADAMS ST 1115 S ALBANY AVE | Owned by City V Owned by City Y Owned by City Y Owned by City Y Owned by City - | PD 30 PD 30 PD 30 PD 30 RS-3 RS-3 RT-4 RS-3 M1-1 RS-3 RS-3 RS-3 RS-3 RS-3 RS-3 RS-3 RS-3 | 28 WEST GARFIELD PARK 28 NEAR WEST SIDE 28 NEAR WEST SIDE 28 NEAR WEST SIDE 28 WEST GARFIELD PARK 28 AUSTIN | Unverified Partially Verified Partially Verified Partially Verified Verified Verified Unverified Unverified Unverified Unverified Unverified Unverified Unverified Unverified Verified Verified Verified Verified | 4/11/2003 |
| 17-18-320-067-0000 17-18-320-030-0000 17-18-320-039-0000 16-10-403-017-0000 16-09-323-022-0000 16-09-313-004-0000 16-10-100-036-0000 16-10-100-036-0000 16-10-106-010-0000 16-10-106-010-0000 16-11-106-010-0000 16-13-404-027-0000 16-13-404-027-0000 16-13-102-00000000000000000000000000000000 | 2128 W OGDEN AVE 2126 W OGDEN AVE 2134 W OGDEN AVE 4054 W CARROLL AVE 44 N LATROBE AVE 223 N LATROBE AVE 152 N LAPORTE AVE 4700 W SUPERIOR ST 4655 W HURON ST 4735 W ERIE ST 179 N CICERO AVE 2738 W LEXINGTON ST 3530 W ADAMS ST 1115 S ALBANY AVE 20 S SACRAMENTO BLVD | Owned by City Y Owned by City Y Owned by City Y Owned by City Y Owned by City - | PD 30 PD 30 PD 30 RS-3 RS-3 RS-3 RT-4 RS-3 M1-1 RS-3 RS-3 RS-3 RS-4 RT-4 RM-5 RT-4 | 28 WEST GARFIELD PARK 28 NEAR WEST SIDE 28 NEAR WEST SIDE 28 NEAR WEST SIDE 28 WEST GARFIELD PARK 28 AUSTIN 28 EAST GARFIELD PARK 29 EAST GARFIELD PARK 20 EAST GARFIELD PARK 20 EAST GARFIELD PARK | Unverified Partially Verified Partially Verified Partially Verified Verified Verified Unverified Unverified Unverified Unverified Unverified Unverified Unverified Verified Verified Verified Verified Verified Verified Unverified Unverified | 4/11/2003 |
| 17-18-320-067-0000 17-18-320-030-0000 17-18-320-039-0000 16-10-403-017-0000 16-09-323-022-0000 16-09-313-004-0000 16-10-100-036-0000 16-10-100-036-0000 16-10-106-009-0000 16-10-106-009-0000 16-10-138-001-0000 16-13-318-001-0000 16-13-318-001-0000 16-13-33-00000 16-13-318-001-0000 16-13-318-001-0000 16-13-318-001-0000 16-13-318-001-0000 16-13-318-001-0000 16-13-318-001-0000 16-13-318-001-0000 16-13-318-001-0000 16-13-102-00000 16-13-102-0000000 | 2128 W OGDEN AVE 2126 W OGDEN AVE 2134 W OGDEN AVE 4054 W CARROLL AVE 44 N LATROBE AVE 223 N LATROBE AVE 152 N LAPORTE AVE 4700 W SUPERIOR ST 4655 W HURON ST 4733 W ERIE ST 179 N CICERO AVE 2738 W LEXINGTON ST 3530 W ADAMS ST 1115 S ALBANY AVE 20 S SACRAMENTO BLVD | Owned by City - Owned by City Y Owned by City Y Owned by City Y Owned by City - | PD 30 PD 30 PD 30 RS-3 RS-3 RS-3 RT-4 RS-3 M1-1 RS-3 RS-3 RS-3 RS-3 RS-2 RT-4 RM-5 RT-4 | 28 WEST GARFIELD PARK 28 NEAR WEST SIDE 28 NEAR WEST SIDE 28 NEAR WEST SIDE 28 WEST GARFIELD PARK 28 AUSTIN 28 EAST GARFIELD PARK | Unverified Partially Verified Partially Verified Partially Verified Verified Verified Unverified Verified Verified Verified Unverified Unverified Unverified Unverified Unverified | 4/11/2003 |
| 17-18-320-067-0000 17-18-320-030-0000 17-18-320-039-0000 16-10-403-017-0000 16-09-323-022-0000 16-09-313-004-0000 16-09-416-023-0000 16-10-100-036-0000 16-10-106-010-0000 16-10-118-001-0000 16-13-318-001-0000 16-13-3102-0000 16-13-3102-0000 16-13-3102-0000 16-13-3102-0000 16-13-102-0000 16-13-102-0000 16-13-102-0000 16-13-102-0000 16-13-102-0000 17-20-116-006-0000 | 2128 W OGDEN AVE 2126 W OGDEN AVE 2134 W OGDEN AVE 4054 W CARROLL AVE 44 N LATROBE AVE 223 N LATROBE AVE 152 N LAPORTE AVE 4700 W SUPERIOR ST 4755 W HURON ST 4735 W ERIE ST 173 N CICERO AVE 2738 W LEXINGTON ST 3530 W ADAMS ST 1115 S ALBANY AVE 20 S SACRAMENTO BLVD 30 S SACRAMENTO BLVD 1413 S ASHLAND AVE | Owned by City V Owned by City Y Owned by City Y Owned by City Y Owned by City - | PD 30 PD 30 PD 30 RS-3 RS-3 RT-4 RS-3 M1-1 RS-3 RS-2 RT-4 RM-5 RT-4 RM-5 RT-4 | 28 WEST GARFIELD PARK 28 NEAR WEST SIDE 28 NEAR WEST SIDE 28 NEAR WEST SIDE 28 WEST GARRIELD PARK 28 AUSTIN 28 EAST GARFIELD PARK 28 NORTH LAWNDALE 28 EAST GARFIELD PARK 28 AUST GARFIELD PARK 28 AUST GARFIELD PARK 28 NORTH LAWNDALE 28 EAST GARFIELD PARK 28 NORTH GARFIELD PARK | Unverified Partially Verified Partially Verified Partially Verified Verified Verified Unverified Unverified Unverified Unverified Unverified Unverified Unverified Verified Verified Verified Partially Verified Unverified Unverified Unverified Unverified Unverified Unverified Unverified | 4/11/2003 |
| 17-18-320-067-0000 17-18-320-030-0000 17-18-320-039-0000 16-10-403-017-0000 16-09-323-022-0000 16-09-313-004-0000 16-10-100-036-0000 16-10-100-036-0000 16-10-106-010-0000 16-10-106-010-0000 16-13-404-027-0000 16-13-404-027-0000 16-13-102-0000 16-13-102-00000 16-13-102-00000 16-13-102-00000 16-13-102-000000 16-13-102-00000000000000000000000000000000 | 2128 W OGDEN AVE 2126 W OGDEN AVE 2134 W OGDEN AVE 4054 W CARROLL AVE 44 N LATROBE AVE 223 N LATROBE AVE 152 N LAPORTE AVE 4700 W SUPERIOR ST 4655 W HURON ST 4735 W ERIE ST 4733 W ERIE ST 179 N CICERO AVE 2738 W LEXINGTON ST 3530 W ADAMS ST 1115 A LIBANY AVE 20 S SACRAMENTO BLVD 1413 S ASHLAND AVE 3048 W ROOSEVELT RD | Owned by City - Owned by City Y Owned by City Y Owned by City Y Owned by City - | PD 30 PD 30 RS-3 RS-3 RS-3 RT-4 RS-3 RS-3 RS-3 RS-3 RS-4 RM-1 RS-3 RS-4 RT-4 RM-5 RT-4 RT-4 RT-4 PD 896 | 28 WEST GARFIELD PARK 28 NEAR WEST SIDE 28 NEAR WEST SIDE 28 NEAR WEST SIDE 28 WEST GARFIELD PARK 28 AUSTIN 28 EAST GARFIELD PARK 29 EAST GARFIELD PARK 20 EAST GARFIELD PARK 21 EAST GARFIELD PARK 22 EAST GARFIELD PARK 23 EAST GARFIELD PARK 24 EAST GARFIELD PARK 25 EAST GARFIELD PARK 26 EAST GARFIELD PARK 27 EAST GARFIELD PARK 28 EAST GARFIELD PARK 29 EAST GARFIELD PARK 20 EAST GARFIELD PARK 21 EAST GARFIELD PARK 22 EAST GARFIELD PARK 23 EAST GARFIELD PARK 24 EAST GARFIELD PARK 25 EAST GARFIELD PARK 26 EAST GARFIELD PARK 27 EAST GARFIELD PARK 28 EAST GARFIELD PARK 28 EAST GARFIELD PARK 29 EAST GARFIELD PARK 29 EAST GARFIELD PARK 20 EAST GARFIELD PARK 20 EAST GARFIELD PARK 21 EAST GARFIELD PARK 22 EAST GARFIELD PARK 23 EAST GARFIELD PARK 24 EAST GARFIELD PARK 26 EAST GARFIELD PARK 27 EAST GARFIELD PARK 28 EAST GARFIELD PARK 29 EAST GARFIELD PARK 20 EAST GARFIELD PARK 21 EAST GARFIELD PARK 21 EAST GARFIELD PARK 22 EAST GARFIELD PARK 23 EAST GARFIELD PARK 24 EAST GARFIELD PARK 26 EAST GARFIELD PARK 27 EAST GARFIELD PARK 28 EAST GARFIELD PARK 28 EAST GARFIELD PARK 29 EAST GARFIELD PARK 29 EAST GARFIELD PARK 20 EAST GARFIELD PARK 21 EAST GARFIELD PARK | Unverified Partially Verified Partially Verified Partially Verified Verified Verified Unverified Verified Verified Verified Verified Unverified Unverified Unverified Unverified Unverified Unverified Unverified Unverified | 4/11/2003 |
| 17-18-320-067-0000 17-18-320-030-0000 17-18-320-039-0000 16-10-403-017-0000 16-09-323-022-0000 16-09-313-004-0000 16-09-416-023-0000 16-10-100-036-0000 16-10-106-010-0000 16-10-118-001-0000 16-13-318-001-0000 16-13-3102-0000 16-13-3102-0000 16-13-3102-0000 16-13-3102-0000 16-13-102-0000 16-13-102-0000 16-13-102-0000 16-13-102-0000 16-13-102-0000 17-20-116-006-0000 | 2128 W OGDEN AVE 2126 W OGDEN AVE 2134 W OGDEN AVE 4054 W CARROLL AVE 44 N LATROBE AVE 223 N LATROBE AVE 152 N LAPORTE AVE 4700 W SUPERIOR ST 4755 W HURON ST 4735 W ERIE ST 173 N CICERO AVE 2738 W LEXINGTON ST 3530 W ADAMS ST 1115 S ALBANY AVE 20 S SACRAMENTO BLVD 30 S SACRAMENTO BLVD 1413 S ASHLAND AVE | Owned by City V Owned by City Y Owned by City Y Owned by City Y Owned by City - | PD 30 PD 30 PD 30 RS-3 RS-3 RS-3 RT-4 RS-3 RS-3 B3-2 RT-4 RM-5 RT-4 RT-4 PD 896 CL-3 RT-4 | 28 WEST GARFIELD PARK 28 NEAR WEST SIDE 28 NEAR WEST SIDE 28 NEAR WEST SIDE 28 WEST GARRIELD PARK 28 AUSTIN 28 EAST GARFIELD PARK 28 NEAR WEST SIDE 28 NORTH LAWNDALE 28 NORTH LAWNDALE 28 EAST GARFIELD PARK | Unverified Partially Verified Partially Verified Partially Verified Verified Verified Unverified Verified Verified Unverified Unverified Unverified Unverified Unverified Unverified Unverified Unverified Unverified | 4/11/2003 |
| 17-18-320-067-0000 17-18-320-030-0000 17-18-320-039-0000 16-10-403-017-0000 16-09-323-022-0000 16-09-313-004-0000 16-10-100-036-0000 16-10-100-036-0000 16-10-106-010-0000 16-10-106-010-0000 16-13-404-027-0000 16-13-404-027-0000 16-13-102-0000 16-13-102-00000 16-13-102-00000 16-13-102-00000 16-13-102-000000 16-13-102-00000000000000000000000000000000 | 2128 W OGDEN AVE 2126 W OGDEN AVE 2134 W OGDEN AVE 4054 W CARROLL AVE 44 N LATROBE AVE 223 N LATROBE AVE 152 N LAPORTE AVE 4700 W SUPERIOR ST 4655 W HURON ST 4735 W ERIE ST 4733 W ERIE ST 179 N CICERO AVE 2738 W LEXINGTON ST 3530 W ADAMS ST 1115 A LIBANY AVE 20 S SACRAMENTO BLVD 1413 S ASHLAND AVE 3048 W ROOSEVELT RD | Owned by City - Owned by City Y Owned by City Y Owned by City Y Owned by City - | PD 30 PD 30 RS-3 RS-3 RS-3 RT-4 RS-3 RS-3 RS-3 RS-3 RS-4 RM-1 RS-3 RS-4 RT-4 RM-5 RT-4 RT-4 RT-4 PD 896 | 28 WEST GARFIELD PARK 28 NEAR WEST SIDE 28 NEAR WEST SIDE 28 NEAR WEST SIDE 28 WEST GARFIELD PARK 28 AUSTIN 28 EAST GARFIELD PARK 29 EAST GARFIELD PARK 20 EAST GARFIELD PARK 21 EAST GARFIELD PARK 22 EAST GARFIELD PARK 23 EAST GARFIELD PARK 24 EAST GARFIELD PARK 25 EAST GARFIELD PARK 26 EAST GARFIELD PARK 27 EAST GARFIELD PARK 28 EAST GARFIELD PARK 29 EAST GARFIELD PARK 20 EAST GARFIELD PARK 21 EAST GARFIELD PARK 22 EAST GARFIELD PARK 23 EAST GARFIELD PARK 24 EAST GARFIELD PARK 25 EAST GARFIELD PARK 26 EAST GARFIELD PARK 27 EAST GARFIELD PARK 28 EAST GARFIELD PARK 28 EAST GARFIELD PARK 29 EAST GARFIELD PARK 29 EAST GARFIELD PARK 20 EAST GARFIELD PARK 20 EAST GARFIELD PARK 21 EAST GARFIELD PARK 22 EAST GARFIELD PARK 23 EAST GARFIELD PARK 24 EAST GARFIELD PARK 26 EAST GARFIELD PARK 27 EAST GARFIELD PARK 28 EAST GARFIELD PARK 29 EAST GARFIELD PARK 20 EAST GARFIELD PARK 21 EAST GARFIELD PARK 21 EAST GARFIELD PARK 22 EAST GARFIELD PARK 23 EAST GARFIELD PARK 24 EAST GARFIELD PARK 26 EAST GARFIELD PARK 27 EAST GARFIELD PARK 28 EAST GARFIELD PARK 28 EAST GARFIELD PARK 29 EAST GARFIELD PARK 29 EAST GARFIELD PARK 20 EAST GARFIELD PARK 21 EAST GARFIELD PARK | Unverified Partially Verified Partially Verified Partially Verified Verified Verified Unverified Verified Verified Verified Verified Unverified Unverified Unverified Unverified Unverified Unverified Unverified Unverified | 4/11/2003 |
| 17-18-320-067-0000 17-18-320-030-0000 17-18-320-039-0000 16-10-403-017-0000 16-09-323-022-0000 16-09-313-004-0000 16-09-313-004-0000 16-10-106-003-0000 16-10-106-009-0000 16-10-318-001-0000 16-13-3404-027-0000 16-13-326-006-0000 16-13-326-006-0000 16-13-326-006-0000 16-13-326-038-0000 17-20-116-006-0000 16-13-326-038-0000 16-13-326-038-0000 16-13-10-021-00000 16-13-10-012-00000 16-13-10-012-00000 16-13-10-012-00000000000000000000000000000 | 2128 W OGDEN AVE 2126 W OGDEN AVE 2134 W OGDEN AVE 4054 W CARROLL AVE 44 N LATROBE AVE 223 N LATROBE AVE 152 N LAPORTE AVE 4700 W SUPPRIOR ST 4655 W HURON ST 4733 W ERIE ST 4733 W ERIE ST 179 N CICERO AVE 2738 W LEXINGTON ST 3530 W ADAMS ST 1115 S ALBANY AVE 20 S SACRAMENTO BLVD 1413 S ASHLAND AVE 3048 W ROOSEVELT RD 43 S ALBANY AVE | Owned by City V Owned by City Y Owned by City Y Owned by City Y Owned by City - | PD 30 PD 30 PD 30 RS-3 RS-3 RS-3 RT-4 RS-3 RS-3 B3-2 RT-4 RM-5 RT-4 RT-4 PD 896 CL-3 RT-4 | 28 WEST GARFIELD PARK 28 NEAR WEST SIDE 28 NEAR WEST SIDE 28 NEAR WEST SIDE 28 WEST GARRIELD PARK 28 AUSTIN 28 EAST GARFIELD PARK 28 NEAR WEST SIDE 28 NORTH LAWNDALE 28 NORTH LAWNDALE 28 EAST GARFIELD PARK | Unverified Partially Verified Partially Verified Partially Verified Verified Verified Unverified Verified Verified Unverified Unverified Unverified Unverified Unverified Unverified Unverified Unverified Unverified | 4/11/2003 |
| 17-18-320-067-0000 17-18-320-030-0000 17-18-320-039-0000 16-10-403-017-0000 16-09-323-022-0000 16-09-313-004-0000 16-09-313-004-0000 16-10-100-036-00000 16-10-100-0010-00000 16-10-106-010-00000 16-10-106-010-00000 16-13-404-027-00000 16-13-102-0010-000000000000000000000000000 | 2128 W OGDEN AVE 2126 W OGDEN AVE 2134 W OGDEN AVE 4054 W CARROLL AVE 44 N LATROBE AVE 223 N LATROBE AVE 152 N LAPORTE AVE 4700 W SUPERIOR ST 4655 W HURON ST 4735 W ERIE ST 4733 W ERIE ST 179 N CICERO AVE 2738 W LEXINGTON ST 3530 W ADAMS ST 1115 A LIBANY AVE 20 S SACRAMENTO BLVD 1413 S ASHLAND AVE 3048 W ROOSEVELT RD 43 S ALBANY AVE 1128 S SACRAMENTO BLVD 1128 S SACRAMENTO BLVD | Owned by City - Owned by City Y Owned by City Y Owned by City Y Owned by City - | PD 30 PD 30 RS-3 RS-3 RS-3 RT-4 RS-3 RS-3 RS-3 RT-4 RM-5 RT-4 RT-4 RT-4 RT-4 RT-4 RT-4 RT-4 RT-4 | 28 WEST GARFIELD PARK 28 NEAR WEST SIDE 28 NEAR WEST SIDE 28 NEAR WEST SIDE 28 WEST GARFIELD PARK 28 AUSTIN 28 EAST GARFIELD PARK 29 EAST GARFIELD PARK 29 EAST GARFIELD PARK 20 EAST GARFIELD PARK 20 EAST GARFIELD PARK 21 EAST GARFIELD PARK 22 NORTH LAWNDALE 23 NORTH LAWNDALE 24 NORTH LAWNDALE 25 NORTH LAWNDALE 26 NORTH LAWNDALE 27 NORTH LAWNDALE 28 NORTH LAWNDALE 28 NORTH LAWNDALE | Unverified Partially Verified Partially Verified Partially Verified Verified Verified Unverified Verified Verified Verified Verified Unverified | 4/11/2003 |
| 17-18-320-067-0000 17-18-320-030-0000 17-18-320-039-0000 16-10-403-017-0000 16-09-323-022-0000 16-09-313-004-0000 16-09-416-023-0000 16-10-100-0000 16-10-105-001-0000 16-10-106-009-0000 16-10-318-001-0000 16-13-3404-027-0000 16-13-326-006-0000 16-13-326-006-0000 16-13-326-038-0000 17-20-116-006-0000 16-13-326-038-0000 16-13-326-038-0000 16-13-327-028-0000 16-13-327-028-0000 16-13-328-029-0000 16-13-328-029-0000 16-13-328-029-0000 16-13-328-029-0000 | 2128 W OGDEN AVE 2126 W OGDEN AVE 2134 W OGDEN AVE 4054 W CARROLL AVE 44 N LATROBE AVE 223 N LATROBE AVE 152 N LAPORTE AVE 152 N LAPORTE AVE 4700 W SUPERIOR ST 4755 W HURON ST 4733 W ERIE ST 179 N CICERO AVE 2738 W LEXINGTON ST 3530 W ADAMS ST 1115 S ALBANY AVE 20 S SACRAMENTO BLVD 1413 S ASHLAND AVE 3048 W ROOSEVELT RD 43 S ALBANY AVE 1128 S SACRAMENTO BLVD 1140 S RICHMOND ST | Owned by City Y Owned by City - | PD 30 PD 30 PD 30 RS-3 RS-3 RS-3 RT-4 RS-3 RS-3 RT-4 RS-3 RS-2 RT-4 RT-4 PD 896 C1-3 RT-4 RT-4 RT-4 RT-4 RT-4 RT-4 RT-4 RT-4 | 28 WEST GARFIELD PARK 28 NEAR WEST SIDE 28 NEAR WEST SIDE 28 NEAR WEST SIDE 28 WEST GARRIELD PARK 28 AUSTIN 28 EAST GARFIELD PARK 28 NORTH LAWNDALE 28 EAST GARFIELD PARK 28 NORTH LAWNDALE 28 RORTH LAWNDALE 28 EAST GARFIELD PARK 28 NORTH LAWNDALE 28 RORTH LAWNDALE 28 NORTH LAWNDALE | Unverified Partially Verified Partially Verified Partially Verified Verified Verified Unverified | 4/11/2003 |
| 17-18-320-067-0000 17-18-320-030-0000 17-18-320-039-0000 16-10-403-017-0000 16-09-323-022-0000 16-09-313-004-0000 16-09-416-023-0000 16-10-100-036-0000 16-10-106-010-0000 16-10-118-001-0000 16-13-102-0000 16-13-3404-027-0000 16-13-326-006-0000 16-13-102-032-0000 16-13-326-006-0000 16-13-326-006-0000 16-13-326-006-0000 16-13-326-006-0000 16-13-326-006-0000 16-13-327-028-0000 16-13-328-038-0000 16-13-328-038-0000 16-13-328-038-0000 16-13-328-038-0000 16-13-328-038-0000 16-13-328-038-0000 16-13-328-038-0000 16-13-328-038-0000 16-13-328-038-0000 16-13-328-038-0000 16-13-328-038-0000 16-13-328-038-0000 16-13-328-038-0000 16-13-328-038-0000 16-13-328-038-0000 16-13-328-038-0000 16-13-328-038-0000 16-13-328-038-0000 16-13-328-038-0000 16-13-328-038-0000 16-13-328-038-0000 | 2128 W OGDEN AVE 2126 W OGDEN AVE 2134 W OGDEN AVE 4054 W CARROLL AVE 44 N LATROBE AVE 223 N LATROBE AVE 152 N LAPORTE AVE 152 N LAPORTE AVE 4700 W SUPERIOR ST 4655 W HURON ST 4735 W ERIE ST 4733 W ERIE ST 1739 N CICERO AVE 2738 W LEXINGTON ST 3530 W ADAMS ST 1115 S ALBANY AVE 20 S SACRAMENTO BLVD 1413 S ASHLAND AVE 3048 W ROOSEVELT RD 43 S ALBANY AVE 1128 S SACRAMENTO BLVD 1140 S RICHMOND ST 4359 W MONROE ST 4318 W WILCOX ST | Owned by City Owned by City Y Owned by City | PD 30 PD 30 RS-3 RS-3 RS-3 RT-4 RS-3 RT-4 RS-3 RT-4 RT-4 RT-4 RT-4 RT-4 RT-4 RT-4 RT-4 | 28 WEST GARFIELD PARK 28 NEAR WEST SIDE 28 NEAR WEST SIDE 28 NEAR WEST SIDE 28 WEST GARRIELD PARK 28 AUSTIN 28 EAST GARFIELD PARK 28 NORTH LAWNDALE 28 EAST GARFIELD PARK 28 NORTH LAWNDALE 28 WEST GARFIELD PARK | Unverified Partially Verified Partially Verified Partially Verified Verified Verified Unverified | 4/11/2003 |
| 17-18-320-067-0000 17-18-320-030-0000 17-18-320-039-0000 16-10-403-017-0000 16-09-323-022-0000 16-09-313-004-0000 16-10-100-036-0000 16-10-100-036-0000 16-10-100-0000 16-10-106-010-0000 16-11-106-010-0000 16-13-404-027-0000 16-13-404-027-0000 16-13-102-007-0000 16-13-102-007-0000 16-13-102-007-0000 16-13-102-007-0000 16-13-102-007-0000 16-13-102-007-0000 16-13-203-00000 16-13-203-00000 16-13-203-00000 16-13-204-003-00000 16-13-205-0000000000000000000000000000000000 | 2128 W OGDEN AVE 2126 W OGDEN AVE 2134 W OGDEN AVE 4054 W CARROLL AVE 44 N LATROBE AVE 223 N LATROBE AVE 152 N LAPORTE AVE 4700 W SUPERIOR ST 4655 W HURON ST 4735 W ERIE ST 4733 W ERIE ST 179 N CICERO AVE 2738 W LEXINGTON ST 3530 W ADAMS ST 1115 S ALBANY AVE 20 S SACRAMENTO BLVD 1413 S ASHLAND AVE 3048 W ROOSEVELT RD 43 S ALBANY AVE 1128 S SACRAMENTO BLVD 1140 S RICHMOND ST 4359 W MONROE ST 4318 W WILCOX ST 4110 W WILCOX ST | Owned by City Y Owned by City - | PD 30 PD 30 RS-3 RS-3 RS-3 RT-4 RS-3 RS-3 RT-4 RS-3 RT-4 RM-5 RT-4 RT-4 RT-4 RT-4 RT-4 RT-4 RT-4 RT-4 | 28 WEST GARFIELD PARK 28 NEAR WEST SIDE 28 NEAR WEST SIDE 28 NEAR WEST SIDE 28 WEST GARFIELD PARK 28 AUSTIN 28 EAST GARFIELD PARK 28 EAST GARFIELD PARK 28 NORTH LAWNDALE 28 WEST GARFIELD PARK 28 WEST GARFIELD PARK 28 WEST GARFIELD PARK 28 WEST GARFIELD PARK | Unverified Partially Verified Partially Verified Partially Verified Verified Verified Unverified Verified Verified Verified Verified Unverified | 4/11/2003 |
| 17-18-320-067-0000 17-18-320-030-0000 17-18-320-039-0000 16-10-403-017-0000 16-09-323-022-0000 16-09-313-004-0000 16-09-416-023-0000 16-10-100-036-0000 16-10-100-036-0000 16-10-106-009-0000 16-10-318-001-0000 16-13-3404-027-0000 16-13-3404-027-0000 16-13-326-006-0000 16-13-326-003-0000 16-13-326-038-0000 16-13-326-038-0000 16-13-320-0000 16-13-320-0000 16-13-320-0000 16-13-320-0000 16-13-320-0000 16-13-320-0000 16-13-320-0000 16-13-320-0000 16-13-320-0000 16-13-320-0000 16-13-320-0000 16-13-320-0000 16-13-320-0000 16-15-204-001-0000 16-15-204-001-0000 16-15-204-001-0000 16-15-204-001-0000 16-15-204-001-0000 16-15-204-001-0000 16-15-204-001-0000 16-15-204-001-0000 | 2128 W OGDEN AVE 2126 W OGDEN AVE 2134 W OGDEN AVE 4054 W CARROLL AVE 44 N LATROBE AVE 223 N LATROBE AVE 152 N LAPORTE AVE 152 N LAPORTE AVE 4700 W SUPERIOR ST 4755 W HIRON ST 4733 W ERIE ST 179 N CICERO AVE 2738 W LEXINGTON ST 3530 W ADAMS ST 1115 S ALBANY AVE 20 S SACRAMENTO BLVD 1413 S ASHLAND AVE 3048 W ROOSEVELT RD 43 S ALBANY AVE 1128 S SACRAMENTO BLVD 1140 S RICHMOND ST 4359 W MONROE ST 4318 W WILCOX ST 4110 W WILCOX ST 4104 W MONROE ST 4110 W WILCOX ST 4104 W ADAMS ST | Owned by City Y Owned by City - | PD 30 PD 30 RS-3 RS-3 RS-3 RT-4 RS-3 RT-4 RS-3 RS-3 RT-4 RS-3 RT-4 RT-4 RT-4 RT-4 RT-4 RT-4 RT-4 RT-4 | 28 WEST GARFIELD PARK 28 NEAR WEST SIDE 28 NEAR WEST SIDE 28 NEAR WEST SIDE 28 WEST GARRIELD PARK 28 AUSTIN 28 EAST GARFIELD PARK 28 EAST GARFIELD PARK 28 EAST GARFIELD PARK 28 NORTH LAWNDALE 28 EAST GARFIELD PARK 28 NORTH LAWNDALE 28 EAST GARFIELD PARK 28 NORTH LAWNDALE 28 NORTH LAWNDALE 28 NORTH LAWNDALE 28 WEST GARFIELD PARK | Unverified Partially Verified Partially Verified Partially Verified Verified Verified Unverified | 4/11/2003 |
| 17-18-320-067-0000 17-18-320-030-0000 17-18-320-039-0000 16-10-403-017-0000 16-09-323-022-0000 16-09-313-004-0000 16-10-100-036-0000 16-10-100-036-0000 16-10-100-0000 16-10-106-010-0000 16-11-106-010-0000 16-13-404-027-0000 16-13-404-027-0000 16-13-102-007-0000 16-13-102-007-0000 16-13-102-007-0000 16-13-102-007-0000 16-13-102-007-0000 16-13-102-007-0000 16-13-203-00000 16-13-203-00000 16-13-203-00000 16-13-204-003-00000 16-13-205-0000000000000000000000000000000000 | 2128 W OGDEN AVE 2126 W OGDEN AVE 2134 W OGDEN AVE 4054 W CARROLL AVE 44 N LATROBE AVE 223 N LATROBE AVE 152 N LAPORTE AVE 4700 W SUPERIOR ST 4655 W HURON ST 4735 W ERIE ST 4733 W ERIE ST 179 N CICERO AVE 2738 W LEXINGTON ST 3530 W ADAMS ST 1115 S ALBANY AVE 20 S SACRAMENTO BLVD 1413 S ASHLAND AVE 3048 W ROOSEVELT RD 43 S ALBANY AVE 1128 S SACRAMENTO BLVD 1140 S RICHMOND ST 4359 W MONROE ST 4318 W WILCOX ST 4110 W WILCOX ST | Owned by City Y Owned by City - | PD 30 PD 30 RS-3 RS-3 RS-3 RT-4 RS-3 RS-3 RT-4 RS-3 RT-4 RM-5 RT-4 RT-4 RT-4 RT-4 RT-4 RT-4 RT-4 RT-4 | 28 WEST GARFIELD PARK 28 NEAR WEST SIDE 28 NEAR WEST SIDE 28 NEAR WEST SIDE 28 WEST GARFIELD PARK 28 AUSTIN 28 EAST GARFIELD PARK 28 EAST GARFIELD PARK 28 NORTH LAWNDALE 28 WEST GARFIELD PARK 28 WEST GARFIELD PARK 28 WEST GARFIELD PARK 28 WEST GARFIELD PARK | Unverified Partially Verified Partially Verified Partially Verified Verified Verified Unverified Verified Verified Verified Verified Unverified | 4/11/2003 |
| 17-18-320-067-0000 17-18-320-030-0000 17-18-320-039-0000 16-10-403-017-0000 16-09-323-022-0000 16-09-313-004-0000 16-09-416-023-0000 16-10-100-036-0000 16-10-100-036-0000 16-10-106-009-0000 16-10-318-001-0000 16-13-3404-027-0000 16-13-3404-027-0000 16-13-326-006-0000 16-13-326-003-0000 16-13-326-038-0000 16-13-326-038-0000 16-13-320-0000 16-13-320-0000 16-13-320-0000 16-13-320-0000 16-13-320-0000 16-13-320-0000 16-13-320-0000 16-13-320-0000 16-13-320-0000 16-13-320-0000 16-13-320-0000 16-13-320-0000 16-13-320-0000 16-15-204-001-0000 16-15-204-001-0000 16-15-204-001-0000 16-15-204-001-0000 16-15-204-001-0000 16-15-204-001-0000 16-15-204-001-0000 16-15-204-001-0000 | 2128 W OGDEN AVE 2126 W OGDEN AVE 2134 W OGDEN AVE 4054 W CARROLL AVE 44 N LATROBE AVE 223 N LATROBE AVE 152 N LAPORTE AVE 152 N LAPORTE AVE 4700 W SUPERIOR ST 4755 W HIRON ST 4733 W ERIE ST 179 N CICERO AVE 2738 W LEXINGTON ST 3530 W ADAMS ST 1115 S ALBANY AVE 20 S SACRAMENTO BLVD 1413 S ASHLAND AVE 3048 W ROOSEVELT RD 43 S ALBANY AVE 1128 S SACRAMENTO BLVD 1140 S RICHMOND ST 4359 W MONROE ST 4318 W WILCOX ST 4110 W WILCOX ST 4104 W MONROE ST 4110 W WILCOX ST 4104 W ADAMS ST | Owned by City Y Owned by City - | PD 30 PD 30 RS-3 RS-3 RS-3 RT-4 RS-3 RT-4 RS-3 RS-3 RT-4 RS-3 RT-4 RT-4 RT-4 RT-4 RT-4 RT-4 RT-4 RT-4 | 28 WEST GARFIELD PARK 28 NEAR WEST SIDE 28 NEAR WEST SIDE 28 NEAR WEST SIDE 28 WEST GARRIELD PARK 28 AUSTIN 28 EAST GARFIELD PARK 28 EAST GARFIELD PARK 28 EAST GARFIELD PARK 28 NORTH LAWNDALE 28 EAST GARFIELD PARK 28 NORTH LAWNDALE 28 EAST GARFIELD PARK 28 NORTH LAWNDALE 28 NORTH LAWNDALE 28 NORTH LAWNDALE 28 WEST GARFIELD PARK | Unverified Partially Verified Partially Verified Partially Verified Verified Verified Unverified | 4/11/2003 |
| 17-18-320-067-0000 17-18-320-030-0000 17-18-320-030-0000 16-10-403-017-0000 16-09-323-022-0000 16-09-313-004-0000 16-10-100-036-0000 16-10-100-036-0000 16-10-100-0000 16-10-106-010-0000 16-11-106-010-0000 16-13-404-027-0000 16-13-404-027-0000 16-13-102-007-0000 16-13-102-007-0000 16-13-102-007-0000 16-13-102-007-0000 16-13-102-007-0000 16-13-102-007-0000 16-13-208-0000 16-13-208-0000 16-13-208-0000 16-13-208-0000 16-13-208-0000 16-13-208-00000 16-13-208-0000 16-13-208-0000 16-13-208-0000 16-15-208-0010000 16-15-208-0010000 16-15-208-0010000 16-15-208-0010000 16-15-208-0010000 16-15-208-0010000 16-15-208-0010000 16-15-208-0010000 16-15-208-0010000 | 2128 W OGDEN AVE 2126 W OGDEN AVE 2134 W OGDEN AVE 4054 W CARROLL AVE 44 N LATROBE AVE 223 N LATROBE AVE 152 N LAPORTE AVE 4700 W SUPERIOR ST 4655 W HURON ST 4735 W ERIE ST 179 N CICERO AVE 2738 W LEXINGTON ST 3530 W ADAMS ST 1115 S ALBANY AVE 20 S SACRAMENTO BLVD 1413 S ASHLAND AVE 3048 W ROOSEVELT RD 43 S ALBANY AVE 1128 S SACRAMENTO BLVD 1140 S RICHMOND ST 4359 W MONROE ST 4318 W WILCOX ST 4048 W ADAMS ST 4110 W WILCOX ST 4048 W ADAMS ST 4218 W JACKSON BLVD 2850 W FLOURNOY ST | Owned by City Y Owned by City - | PD 30 PD 30 RS-3 RS-3 RT-4 RS-3 RT-4 RS-3 RT-4 RT-4 RT-4 RT-4 RT-4 RT-4 RT-4 RT-4 | 28 WEST GARFIELD PARK 28 NEAR WEST SIDE 28 NEAR WEST SIDE 28 NEAR WEST SIDE 28 WEST GARRIELD PARK 28 AUSTIN 28 EAST GARFIELD PARK 28 NORTH LAWNDALE 28 EAST GARFIELD PARK 28 NORTH LAWNDALE 28 NORTH LAWNDALE 28 NORTH LAWNDALE 28 NORTH LAWNDALE 28 WEST GARFIELD PARK | Unverified Partially Verified Partially Verified Partially Verified Verified Verified Unverified | 4/11/2003 |
| 17-18-320-067-0000 17-18-320-030-0000 17-18-320-039-0000 16-10-403-017-0000 16-09-323-022-0000 16-09-313-004-0000 16-09-416-023-0000 16-10-100-036-0000 16-10-100-036-0000 16-10-106-009-0000 16-13-18-001-0000 16-13-18-001-0000 16-13-18-001-0000 16-13-18-001-0000 16-13-102-007-0000 16-13-326-008-0000 16-13-326-008-0000 16-13-326-008-0000 16-13-326-008-0000 16-13-327-008-0000 16-13-328-029-0000 16-13-328-029-0000 16-15-204-001-0000 16-15-204-001-0000 16-15-204-001-0000 16-15-204-001-0000 16-15-208-0000 16-15-208-0000 16-15-208-0000 16-15-208-0000 16-15-208-0000 16-15-213-027-0000 16-15-213-027-0000 16-15-213-027-0000 16-13-310-032-0000 16-15-313-039-0000 | 2128 W OGDEN AVE 2126 W OGDEN AVE 2134 W OGDEN AVE 4054 W CARROLL AVE 44 N LATROBE AVE 223 N LATROBE AVE 152 N LAPORTE AVE 152 N LAPORTE AVE 4700 W SUPERIOR ST 4755 W ERIE ST 4733 W ERIE ST 179 N CICERO AVE 2738 W LEXINGTON ST 3530 W ADAMS ST 1115 S ALBANY AVE 20 S SACRAMENTO BLVD 30 S SACRAMENTO BLVD 1413 S ASHLAND AVE 3048 W ROOSEVELT RD 4359 W MONROE ST 4318 W WILCOX ST 4110 W WILCOX ST 4110 W WILCOX ST 4104 W ADAMS ST 4218 W JACKSON BLVD 850 W FLOURNOY ST 2810 W ADAMS ST 4218 W JACKSON BLVD 850 W FLOURNOY ST 2810 W ADAMS ST 4218 W JACKSON BLVD 850 W FLOURNOY ST 2810 W ROOSEVELT RD | Owned by City Y Owned by City - | PD 30 PD 30 RS-3 RS-3 RS-3 RT-4 RS-3 RT-4 RS-3 RS-3 RT-4 RM-5 RT-4 RT-4 RT-4 RT-4 RT-4 RT-4 RT-4 RT-4 | 28 WEST GARFIELD PARK 28 NEAR WEST SIDE 28 NEAR WEST SIDE 28 NEAR WEST SIDE 28 WEST GARRIELD PARK 28 AUSTIN 28 EAST GARFIELD PARK 28 NORTH LAWNDALE 28 EAST GARFIELD PARK 28 NORTH LAWNDALE 28 NORTH LAWNDALE 28 WEST GARRIELD PARK 28 AUST GARRIELD PAR | Unverified Partially Verified Partially Verified Partially Verified Verified Verified Unverified | 4/11/2003 |
| 17-18-320-067-0000 17-18-320-030-0000 17-18-320-030-0000 15-10-403-017-0000 16-09-323-022-0000 16-09-313-004-0000 16-10-100-036-0000 16-10-100-036-0000 16-10-106-010-0000 16-10-106-010-0000 16-13-3404-027-0000 16-13-3102-032-0000 16-13-3102-032-0000 16-13-326-006-0000 16-13-326-006-0000 16-13-326-006-0000 16-13-326-006-0000 16-13-327-028-0000 16-13-327-028-0000 16-13-328-009-0000 16-15-204-001-0000 16-15-204-001-0000 16-15-204-001-0000 16-15-204-001-0000 16-15-204-001-0000 16-15-211-028-0000 16-15-211-028-0000 16-15-211-028-0000 16-15-211-038-0000 16-15-211-038-0000 16-15-303-025-0000 16-13-333-025-0000 16-13-333-00000 16-14-111-028-0000 | 2128 W OGDEN AVE 2126 W OGDEN AVE 2134 W OGDEN AVE 4054 W CARROLL AVE 44 N LATROBE AVE 223 N LATROBE AVE 122 N LAPORTE AVE 152 N LAPORTE AVE 4700 W SUPERIOR ST 4655 W HURON ST 4735 W ERIE ST 4733 W ERIE ST 179 N CICERO AVE 2738 W LEXINGTON ST 3530 W ADAMS ST 1115 S ALBANY AVE 20 S SACRAMENTO BLVD 1413 S ASHLAND AVE 3048 W ROOSEVELT RD 435 AUR AND AVE 1128 S SACRAMENTO BLVD 1140 S RICHMOND ST 4359 W MONROE ST 4318 W WILCOX ST 4018 W JACKSON BLVD 2850 W FLOURNOY ST 2810 W FLOURNOY ST 2810 W FLOURNOY ST 2810 W ROOSEVELT RD | Owned by City - Owned by City Y Owned by City Y Owned by City Y Owned by City - | PD 30 PD 30 RS-3 RS-3 RS-3 RT-4 RS-3 RT-4 RS-3 RT-4 RT-4 RT-4 RT-4 RT-4 RT-4 RT-4 RT-4 | 28 WEST GARFIELD PARK 28 NEAR WEST SIDE 28 NEAR WEST SIDE 28 NEAR WEST SIDE 28 NEAR WEST SIDE 28 WEST GARRIELD PARK 28 AUSTIN 28 EAST GARFIELD PARK 28 NORTH LAWNDALE 28 NORTH LAWNDALE 28 NORTH LAWNDALE 28 NORTH LAWNDALE 28 WEST GARFIELD PARK 28 EAST GARFIELD PARK 28 AUST | Unverified Partially Verified Partially Verified Partially Verified Verified Verified Unverified | 4/11/2003 |
| 17-18-320-067-0000 17-18-320-030-0000 17-18-320-030-0000 16-10-403-017-0000 16-09-323-022-0000 16-09-313-004-0000 16-09-313-004-0000 16-10-100-036-00000 16-10-100-036-00000 16-10-106-0010-00000 16-10-106-010-00000 16-13-104-0010-00000 16-13-104-0010-000000000000000000000000000 | 2128 W OGDEN AVE 2126 W OGDEN AVE 2134 W OGDEN AVE 4054 W CARROLL AVE 44 N LATROBE AVE 122 N LATROBE AVE 123 N LATROBE AVE 125 N LAPORTE AVE 4700 W SUPERIOR ST 4755 W HURON ST 4733 W ERIE ST 179 N CICERO AVE 2738 W LEXINGTON ST 3530 W ADAMS ST 1115 S ALBANY AVE 20 S SACRAMENTO BLVD 1413 S ASHLAND AVE 1048 W ROOSEVELT RD 43 S ALBANY AVE 1128 S SACRAMENTO BLVD 1413 S SACRAMENTO BLVD 1414 S RICHMOND ST 4359 W MONROE ST 4318 W WILCOX ST 4048 W ADAMS ST 410 W WILCOX ST 4048 W ADAMS ST 4218 W IACKSON BLVD 2850 W FLOURNOY ST 2810 W ROOSEVELT RD 343 S HAMLIN BLVD 3108 W JACKSON BLVD | Owned by City Y Owned by City - | PD 30 PD 30 PD 30 RS-3 RS-3 RS-3 RT-4 RS-3 RS-3 RT-4 RS-3 RS-3 RT-4 RT-4 RT-4 RT-4 RT-4 RT-4 RT-4 RT-4 | 28 WEST GARFIELD PARK 28 NEAR WEST SIDE 28 NEAR WEST SIDE 28 NEAR WEST SIDE 28 WEST GARFIELD PARK 28 AUSTIN 28 EAST GARFIELD PARK 28 EAST GARFIELD PARK 28 EAST GARFIELD PARK 28 MEAR WEST SIDE 28 NORTH LAWNDALE 28 NORTH LAWNDALE 28 WEST GARFIELD PARK 28 NORTH LAWNDALE 28 WEST GARFIELD PARK 28 NORTH LAWNDALE 38 WEST GARFIELD PARK 38 NORTH LAWNDALE 38 NORTH LAWNDAL | Unverified Partially Verified Partially Verified Partially Verified Verified Verified Unverified Verified Verified Verified Verified Unverified | 4/11/2003 |
| 17-18-320-067-0000 17-18-320-030-0000 17-18-320-039-0000 16-10-403-017-0000 16-09-323-022-0000 16-09-313-004-0000 16-09-416-023-0000 16-10-100-036-0000 16-10-100-036-0000 16-10-106-009-0000 16-10-318-001-0000 16-13-3404-027-0000 16-13-3404-027-0000 16-13-326-005-0000 16-13-326-005-0000 16-13-326-005-0000 16-13-326-005-0000 16-13-326-005-0000 16-13-326-005-0000 16-13-326-005-0000 16-13-327-028-0000 16-13-328-029-0000 16-15-204-01-0000 16-15-213-027-0000 16-15-205-0000 16-15-205-0000 16-15-205-0000 16-15-213-027-0000 16-15-213-027-0000 16-15-213-027-0000 16-15-213-027-0000 16-15-213-027-0000 16-13-313-039-0000 16-13-313-039-0000 16-13-313-039-0000 16-13-313-039-0000 16-13-313-039-0000 16-13-313-039-0000 16-13-313-039-0000 16-13-311-038-0000 16-13-114-038-0000 | 2128 W OGDEN AVE 2126 W OGDEN AVE 2134 W OGDEN AVE 4054 W CARROLL AVE 44 N LATROBE AVE 223 N LATROBE AVE 152 N LAPORTE AVE 152 N LAPORTE AVE 4700 W SUPERIOR ST 4755 W ERIE ST 4733 W ERIE ST 179 N CICERO AVE 2738 W LEXINGTON ST 3530 W ADAMS ST 1115 S ALBANY AVE 20 S SACRAMENTO BLVD 30 S SACRAMENTO BLVD 1413 S ASHLAND AVE 3048 W ROOSEVELT RD 435 W WILCOX ST 4110 W WILCOX ST 4110 W WILCOX ST 4110 W WILCOX ST 4128 W JACKSON BLVD 2850 W FLOURNOY ST 2810 W FROOSEVELT RD 334 S HAMILIN BLVD 3108 W JACKSON BLVD 3108 W JACKSON BLVD 3108 W JACKSON BLVD 1108 S W HIPPLE ST | Owned by City Y Owned by City - | PD 30 PD 30 RS-3 RS-3 RS-3 RT-4 RS-3 RT-4 RS-3 RS-3 RT-4 RM-5 RT-4 RT-4 RT-4 RT-4 RT-4 RT-4 RT-4 RT-4 | 28 WEST GARFIELD PARK 28 NEAR WEST SIDE 28 NEAR WEST SIDE 28 NEAR WEST SIDE 28 NEAR WEST SIDE 28 WEST GARFIELD PARK 28 AUSTIN 28 EAST GARFIELD PARK 28 EAST GARFIELD PARK 28 NEAR WEST SIDE NORTH LAWNDALE 28 NORTH LAWNDALE 28 NORTH LAWNDALE 28 WEST GARFIELD PARK 28 NORTH LAWNDALE 28 WEST GARFIELD PARK 28 ONTH LAWNDALE 28 WEST GARFIELD PARK 28 AUST GARFIELD PARK 28 A | Unverified Partially Verified Partially Verified Partially Verified Verified Verified Unverified | 4/11/2003 |
| 17-18-320-067-0000 17-18-320-030-0000 17-18-320-030-0000 16-10-403-017-0000 16-09-323-022-0000 16-09-313-004-0000 16-09-313-004-0000 16-10-100-036-00000 16-10-100-036-00000 16-10-106-0010-00000 16-10-106-010-00000 16-13-104-0010-00000 16-13-104-0010-000000000000000000000000000 | 2128 W OGDEN AVE 2126 W OGDEN AVE 2134 W OGDEN AVE 4054 W CARROLL AVE 44 N LATROBE AVE 122 N LATROBE AVE 123 N LATROBE AVE 125 N LAPORTE AVE 4700 W SUPERIOR ST 4755 W HURON ST 4733 W ERIE ST 179 N CICERO AVE 2738 W LEXINGTON ST 3530 W ADAMS ST 1115 S ALBANY AVE 20 S SACRAMENTO BLVD 1413 S ASHLAND AVE 1048 W ROOSEVELT RD 43 S ALBANY AVE 1128 S SACRAMENTO BLVD 1413 S SACRAMENTO BLVD 1414 S RICHMOND ST 4359 W MONROE ST 4318 W WILCOX ST 4048 W ADAMS ST 410 W WILCOX ST 4048 W ADAMS ST 4218 W IACKSON BLVD 2850 W FLOURNOY ST 2810 W ROOSEVELT RD 343 S HAMLIN BLVD 3108 W JACKSON BLVD | Owned by City Y Owned by City - | PD 30 PD 30 PD 30 RS-3 RS-3 RS-3 RT-4 RS-3 RS-3 RT-4 RS-3 RS-3 RT-4 RT-4 RT-4 RT-4 RT-4 RT-4 RT-4 RT-4 | 28 WEST GARFIELD PARK 28 NEAR WEST SIDE 28 NEAR WEST SIDE 28 NEAR WEST SIDE 28 WEST GARFIELD PARK 28 AUSTIN 28 EAST GARFIELD PARK 28 EAST GARFIELD PARK 28 EAST GARFIELD PARK 28 MEAR WEST SIDE 28 NORTH LAWNDALE 28 NORTH LAWNDALE 28 WEST GARFIELD PARK 28 NORTH LAWNDALE 28 WEST GARFIELD PARK 28 NORTH LAWNDALE 38 WEST GARFIELD PARK 38 NORTH LAWNDALE 38 NORTH LAWNDAL | Unverified Partially Verified Partially Verified Partially Verified Verified Verified Unverified Verified Verified Verified Verified Unverified | 4/11/2003 |
| 17-18-320-067-0000 17-18-320-030-0000 17-18-320-039-0000 16-10-403-017-0000 16-09-323-022-0000 16-09-313-004-0000 16-09-416-023-0000 16-10-100-036-0000 16-10-100-036-0000 16-10-106-009-0000 16-10-318-001-0000 16-13-3404-027-0000 16-13-3404-027-0000 16-13-326-005-0000 16-13-326-005-0000 16-13-326-005-0000 16-13-326-005-0000 16-13-326-005-0000 16-13-326-005-0000 16-13-326-005-0000 16-13-327-028-0000 16-13-328-029-0000 16-15-204-01-0000 16-15-213-027-0000 16-15-205-0000 16-15-205-0000 16-15-205-0000 16-15-213-027-0000 16-15-213-027-0000 16-15-213-027-0000 16-15-213-027-0000 16-15-213-027-0000 16-13-313-039-0000 16-13-313-039-0000 16-13-313-039-0000 16-13-313-039-0000 16-13-313-039-0000 16-13-313-039-0000 16-13-313-039-0000 16-13-311-038-0000 16-13-114-038-0000 | 2128 W OGDEN AVE 2126 W OGDEN AVE 2134 W OGDEN AVE 4054 W CARROLL AVE 44 N LATROBE AVE 223 N LATROBE AVE 152 N LAPORTE AVE 152 N LAPORTE AVE 4700 W SUPERIOR ST 4755 W ERIE ST 4733 W ERIE ST 179 N CICERO AVE 2738 W LEXINGTON ST 3530 W ADAMS ST 1115 S ALBANY AVE 20 S SACRAMENTO BLVD 30 S SACRAMENTO BLVD 1413 S ASHLAND AVE 3048 W ROOSEVELT RD 435 W WILCOX ST 4110 W WILCOX ST 4110 W WILCOX ST 4110 W WILCOX ST 4128 W JACKSON BLVD 2850 W FLOURNOY ST 2810 W FROOSEVELT RD 334 S HAMILIN BLVD 3108 W JACKSON BLVD 3108 W JACKSON BLVD 3108 W JACKSON BLVD 1108 S W HIPPLE ST | Owned by City Y Owned by City - | PD 30 PD 30 RS-3 RS-3 RS-3 RT-4 RS-3 RT-4 RS-3 RS-3 RT-4 RM-5 RT-4 RT-4 RT-4 RT-4 RT-4 RT-4 RT-4 RT-4 | 28 WEST GARFIELD PARK 28 NEAR WEST SIDE 28 NEAR WEST SIDE 28 NEAR WEST SIDE 28 NEAR WEST SIDE 28 WEST GARFIELD PARK 28 AUSTIN 28 EAST GARFIELD PARK 28 EAST GARFIELD PARK 28 NEAR WEST SIDE NORTH LAWNDALE 28 NORTH LAWNDALE 28 NORTH LAWNDALE 28 WEST GARFIELD PARK 28 NORTH LAWNDALE 28 WEST GARFIELD PARK 28 ONTH LAWNDALE 28 WEST GARFIELD PARK 28 AUST GARFIELD PARK 28 A | Unverified Partially Verified Partially Verified Partially Verified Verified Verified Unverified | 4/11/2003 |
| 17-18-320-067-0000 17-18-320-030-0000 17-18-320-030-0000 15-10-403-017-0000 16-09-323-022-0000 16-09-313-004-0000 16-10-100-036-0000 16-10-100-036-0000 16-10-106-010-0000 16-10-106-010-0000 16-13-3404-027-0000 16-13-3102-032-0000 16-13-326-006-0000 16-13-326-006-0000 16-13-326-006-0000 16-13-326-006-0000 16-13-327-028-0000 16-13-327-028-0000 16-13-328-009-0000 16-13-328-009-0000 16-15-204-001-0000 16-15-204-001-0000 16-15-211-028-0000 16-15-211-028-0000 16-15-211-028-0000 16-15-13-037-00000 16-15-13-037-00000 16-15-13-037-00000 16-15-13-037-00000 16-15-13-037-00000 16-13-13-13-03-00000 16-13-113-036-00000 16-13-113-036-00000 16-15-211-028-00000 16-15-211-028-00000 16-15-13-13-030-00000 16-15-13-13-030-00000 16-15-13-13-030-00000 16-15-13-13-030-00000 16-15-13-13-030-00000 | 2128 W OGDEN AVE 2126 W OGDEN AVE 2134 W OGDEN AVE 4054 W CARROLL AVE 44 N LATROBE AVE 223 N LATROBE AVE 122 N LAPORTE AVE 152 N LAPORTE AVE 4700 W SUPERIOR ST 4655 W HURON ST 4735 W ERIE ST 4733 W ERIE ST 179 N CICERO AVE 2738 W LEXINGTON ST 3530 W ADAMS ST 1115 S ALBANY AVE 20 S SACRAMENTO BLVD 304 S SACRAMENTO BLVD 1413 S ASHLAND AVE 3048 W ROOSEVELT RD 435 AUBANY AVE 1128 S SACRAMENTO BLVD 1140 S RICHMOND ST 4359 W MONROE ST 4318 W WILCOX ST 4018 W JACKSON BLVD 2850 W FLOURNOY ST 2810 W ROOSEVELT RD 334 S HAMILIN BLVD 3108 W JACKSON BLVD 2850 W FLOURNOY ST 2810 W ROOSEVELT RD 334 S HAMILIN BLVD 3108 W JACKSON BLVD 3108 W JACKSON BLVD 3148 S WHIPPLE ST 4156 W GLADYS AVE | Owned by City - Owned by City Y Owned by City Y Owned by City Y Owned by City - | PD 30 PD 30 RS-3 RS-3 RS-3 RT-4 RS-3 RT-4 RS-3 RT-4 RT-4 RT-4 RT-4 RT-4 RT-4 RT-4 RT-4 | 28 WEST GARFIELD PARK 28 NEAR WEST SIDE 28 NEAR WEST SIDE 28 NEAR WEST SIDE 28 WEST GARFIELD PARK 28 AUSTIN 28 EAST GARFIELD PARK 28 EAST GARFIELD PARK 28 EAST GARFIELD PARK 28 EAST GARFIELD PARK 28 NORTH LAWNDALE 28 WEST GARFIELD PARK 28 LAST GARFIELD PARK 28 LAST GARFIELD PARK 28 EAST GARFIELD PARK | Unverified Partially Verified Partially Verified Partially Verified Verified Verified Unverified Verified Verified Verified Verified Verified Unverified | 4/11/2003 |
| 17-18-320-067-0000 17-18-320-030-0000 17-18-320-039-0000 16-10-403-017-0000 16-09-323-022-0000 16-09-313-004-0000 16-09-416-023-0000 16-10-100-036-0000 16-10-106-009-0000 16-10-106-009-0000 16-13-18-001-0000 16-13-18-001-0000 16-13-326-006-0000 16-13-326-006-0000 16-13-326-006-0000 16-13-326-006-0000 16-13-326-006-0000 16-13-327-028-0000 16-13-327-028-0000 16-13-328-009-0000 16-13-328-009-0000 16-13-328-009-0000 16-13-328-009-0000 16-13-328-009-0000 16-13-328-009-0000 16-15-204-037-00000 16-15-204-037-00000 16-15-213-027-00000 16-15-213-027-00000 16-15-213-037-00000 16-13-313-039-00000 16-13-313-039-00000 16-13-313-039-00000 16-13-313-039-00000 16-13-313-039-00000 16-13-313-039-00000 16-13-313-039-00000 16-13-313-039-00000 16-13-113-036-00000 16-13-113-036-00000 16-15-1218-023-000000 16-11-113-05-00000000000000000000000000000 | 2128 W OGDEN AVE 2126 W OGDEN AVE 2134 W OGDEN AVE 4054 W CARROLL AVE 44 N LATROBE AVE 223 N LATROBE AVE 152 N LAPORTE AVE 152 N LAPORTE AVE 152 N LAPORTE AVE 153 W ERIE ST 179 N CICERO AVE 2738 W ERIE ST 179 N CICERO AVE 2738 W LEXINGTON ST 3530 W ADAMS ST 1115 S ALBANY AVE 20 S SACRAMENTO BLVD 30 S SACRAMENTO BLVD 1413 S ASHLAND AVE 3048 W ROOSEVELT RD 43 S ALBANY AVE 1128 S SACRAMENTO BLVD 1140 S RICHMOND ST 4359 W MONROE ST 4318 W WILCOX ST 4110 W WILCOX ST 4018 W JACKSON BLVD 2850 W FLOURNOY ST 2810 W FLOURNOY ST 2810 W FLOURNOY ST 2810 W ROOSEVELT RD 334 S HAMILIN BLVD 3148 S WHIPPLE ST 4156 W GLADDYS AVE 271 N PULASKI RD 4028 W MAYPOLE AVE | Owned by City Y Owned by City S | PD 30 PD 30 RS-3 RS-3 RS-3 RT-4 RS-3 RT-4 RS-3 RS-3 RT-4 RM-5 RT-4 RT-4 RT-4 RT-4 RT-4 RT-4 RT-4 RT-4 | 28 WEST GARFIELD PARK 28 NEAR WEST SIDE 28 NEAR WEST SIDE 28 NEAR WEST SIDE 28 NEAR WEST SIDE 28 WEST GARFIELD PARK 28 AUSTIN 28 EAST GARFIELD PARK 28 EAST GARFIELD PARK 28 NEAR WEST SIDE NORTH LAWNDALE 28 NORTH LAWNDALE 28 NORTH LAWNDALE 28 WEST GARFIELD PARK 28 CAST GARFIELD PARK 28 AUST GARFIELD PARK 38 AUSTIN GARFIELD PARK 39 AUSTIN GARFIELD PARK 39 AUSTIN GARFIELD PARK 30 AUSTIN GARFIELD PARK 31 AUSTIN GARFIELD PARK 32 AUSTIN GARFIELD PARK 33 AUSTIN GARFIELD PARK 34 AUSTIN GARFIELD PARK 35 AUSTIN GARFIELD PARK 36 AUSTIN GARFIELD PARK 37 AUSTIN GARFIELD PARK 38 AUSTIN GAR | Unverified Partially Verified Partially Verified Partially Verified Verified Verified Unverified | 4/11/2003 |
| 17-18-320-067-0000 17-18-320-030-0000 17-18-320-030-0000 15-10-403-017-0000 16-09-323-022-0000 16-09-313-004-0000 16-10-100-036-0000 16-10-100-036-0000 16-10-106-010-0000 16-10-106-010-0000 16-11-38-001-0000 16-13-318-001-0000 16-13-326-006-0000 16-13-326-006-0000 16-13-326-006-0000 16-13-326-006-0000 16-13-326-006-0000 16-13-326-006-0000 16-13-326-006-0000 16-13-327-028-0000 16-13-328-009-0000 16-13-328-009-0000 16-15-204-001-0000 16-15-210-028-0000 16-15-210-028-0000 16-15-210-028-0000 16-15-13-037-00000 16-15-13-037-00000 16-15-13-037-00000 16-15-13-13-036-00000 16-15-13-13-036-00000 16-15-218-023-00000 16-15-218-023-00000 16-15-218-023-00000 16-15-13-11-036-00000 16-15-11-1028-00000 16-15-11-1028-00000 16-15-11-1028-00000 16-15-11-1026-00000 16-11-106-0000000000000000000000 | 2128 W OGDEN AVE 2126 W OGDEN AVE 2134 W OGDEN AVE 4054 W CARROLL AVE 44 N LATROBE AVE 223 N LATROBE AVE 122 N LAPORTE AVE 152 N LAPORTE AVE 4700 W SUPERIOR ST 4655 W HURON ST 4735 W ERIE ST 4733 W ERIE ST 179 N CICERO AVE 2738 W LEXINGTON ST 3530 W ADAMS ST 1115 S ALBANY AVE 20 S SACRAMENTO BLVD 30 S SACRAMENTO BLVD 1413 S ASHLAND AVE 3048 W ROOSEVELT RD 43 S ALBANY AVE 1128 S SACRAMENTO BLVD 1140 S RICHMOND ST 4359 W MONROE ST 4318 W WILCOX ST 4018 W MILCOX ST 4018 W ADAMS ST 4218 W JACKSON BLVD 2850 W FLOURNOY ST 2810 W ROOSEVELT RD 334 S HAMILIN BLVD 3108 W JACKSON BLVD 2850 W FLOURNOY ST 2810 W ROOSEVELT RD 334 S HAMILIN BLVD 3108 W JACKSON BLVD 148 S WHIPPLE ST 4156 W GLADYS AVE 271 N PULASKI RD 4028 W MALPOLE AVE 3262 W WALNUT ST | Owned by City Y Owned by City - | PD 30 PD 30 RS-3 RS-3 RS-3 RT-4 RS-3 RT-4 RS-3 RT-4 RT-4 RT-4 RT-4 RT-4 RT-4 RT-4 RT-4 | 28 WEST GARFIELD PARK 28 NEAR WEST SIDE 28 NEAR WEST SIDE 28 NEAR WEST SIDE 28 WEST GARFIELD PARK 28 AUSTIN 29 AUSTIN 20 AUSTIN 20 AUSTIN 20 AUSTIN 21 AUSTIN 22 AUSTIN 23 AUSTIN 24 AUSTIN 25 AUSTIN 26 AUSTIN 27 AUSTIN 28 AUSTIN 28 AUSTIN 28 AUSTIN 28 AUSTIN 28 AUSTIN 29 AUSTIN 20 AUSTIN 20 AUSTIN 21 AUSTIN 22 AUSTIN 23 AUSTIN 24 AUSTIN 25 AAFFIELD PARK 26 AAFFIELD PARK 27 AAFFIELD PARK 28 AUST GARFIELD PARK 28 WEST GARFIELD PARK 28 AUST GARFIELD PARK 28 WEST GARFIELD PARK 28 AUST GARFIELD PARK 28 WEST GARFIELD PARK 28 EAST GARFIELD PARK 28 WEST GARFIELD PARK 28 EAST GARFIELD PARK | Unverified Partially Verified Partially Verified Partially Verified Verified Verified Unverified Verified Verified Verified Verified Unverified Partially Verified Partially Verified | 4/11/2003 |
| 17-18-320-067-0000 17-18-320-030-0000 17-18-320-039-0000 16-10-403-017-0000 16-09-323-022-0000 16-09-313-004-0000 16-09-416-023-0000 16-10-100-0000 16-10-105-001-0000 16-10-106-009-0000 16-10-318-001-0000 16-13-31-004-0000 16-13-31-004-0000 16-13-326-00000 16-13-326-006-0000 16-13-326-038-0000 16-13-320-0000 16-13-320-0000 16-13-326-038-0000 16-13-326-038-0000 16-13-329-0000 16-13-329-0000 16-13-329-0000 16-13-329-0000 16-13-329-0000 16-13-328-029-0000 16-15-204-037-0000 16-15-204-037-0000 16-15-213-027-0000 16-15-213-037-0000 16-13-331-039-0000 16-13-331-039-0000 16-13-3114-030-0000 16-13-13105-0000 16-13-13105-0000 16-13-1305-0000 16-13-1305-0000 16-13-1305-0000 16-13-1305-0000 16-13-1305-0000 16-13-1305-004-0000 16-11-105-004-0000 16-11-105-004-0000 16-11-106-038-0000 16-11-1410-06-030000 16-11-1410-06-038-0000 | 2128 W OGDEN AVE 2126 W OGDEN AVE 2134 W OGDEN AVE 4054 W CARROLL AVE 44 N LATROBE AVE 223 N LATROBE AVE 152 N LAPORTE AVE 152 N LAPORTE AVE 152 N LAPORTE AVE 153 W ERIE ST 179 N CICERO AVE 2738 W ERIE ST 179 N CICERO AVE 2738 W LEXINGTON ST 3530 W ADAMS ST 1115 S ALBANY AVE 20 S SACRAMENTO BLVD 1413 S ASHLAND AVE 30 S SACRAMENTO BLVD 1413 S ASHLAND AVE 128 S SACRAMENTO BLVD 1413 S ASHLAND AVE 128 S SACRAMENTO BLVD 1413 S ALBANY AVE 128 S SACRAMENTO BLVD 1413 S ALBANY AVE 128 S SACRAMENTO BLVD 1410 W ROOSEVELT RD 1435 W WILCOX ST 1410 W WILCOX ST 1410 W WILCOX ST 14218 W JACKSON BLVD 2850 W FLOURNOY ST 2810 W ROOSEVELT RD 334 S HAMILIN BLVD 3108 W JACKSON BLVD 148 S WHIPPLE ST 14156 W GLADYS AVE 271 N PULASKI RD 14028 W MAYPOLE AVE 3622 W WALNUT ST 1418 W LAKE ST | Owned by City Y Owned by City S | PD 30 PD 30 PD 30 RS-3 RS-3 RS-3 RT-4 RS-3 RS-3 RT-4 RS-3 RS-2 RT-4 RT-4 PD 896 C1-3 RT-4 RT-4 RT-4 RT-4 RT-4 RT-4 RT-4 RT-4 | 28 WEST GARFIELD PARK 28 NEAR WEST SIDE 28 NEAR WEST SIDE 28 NEAR WEST SIDE 28 WEST GARFIELD PARK 28 AUSTIN 29 AUSTIN 20 AUSTIN 20 AUSTIN 20 AUSTIN 21 AUSTIN 22 AUSTIN 23 AUSTIN 24 AUSTIN 25 AUSTIN 26 AUSTIN 27 AUSTIN 28 AUSTIN 28 AUSTIN 28 AUSTIN 28 AUSTIN 28 EAST GARFIELD PARK 28 EAST GARFIELD PARK 28 EAST GARFIELD PARK 29 NORTH LAWNDALE 20 EAST GARFIELD PARK 20 WEST GARFIELD PARK 20 WEST GARFIELD PARK 21 WEST GARFIELD PARK 22 WEST GARFIELD PARK 23 WEST GARFIELD PARK 24 WEST GARFIELD PARK 25 WEST GARFIELD PARK 26 WEST GARFIELD PARK 27 EAST GARFIELD PARK 28 WEST GARFIELD PARK 28 WEST GARFIELD PARK 28 EAST GARFIELD PARK 28 EAST GARFIELD PARK 28 WEST GARFIELD PARK 28 | Unverified Partially Verified Partially Verified Partially Verified Verified Verified Unverified Verified Verified Verified Unverified | 4/11/2003 |
| 17-18-320-067-0000 17-18-320-030-0000 17-18-320-039-0000 16-10-403-017-0000 16-09-323-022-0000 16-09-313-004-0000 16-10-100-036-0000 16-10-100-036-0000 16-10-106-010-0000 16-10-106-010-0000 16-13-102-0000 16-13-302-0000 16-13-326-006-0000 16-13-326-006-0000 16-13-326-006-0000 16-13-326-006-0000 16-13-326-006-0000 16-13-326-006-0000 16-13-326-006-0000 16-13-326-006-0000 16-13-326-006-0000 16-13-326-006-0000 16-13-326-006-0000 16-13-326-006-0000 16-13-326-006-0000 16-13-328-009-0000 16-15-204-010-0000 16-15-204-010-0000 16-15-213-027-0000 16-15-213-027-0000 16-15-213-026-0000 16-15-13-10-0000 16-15-13-10-0000 16-13-13-03-0000 16-13-13-03-0000 16-13-13-03-0000 16-13-13-03-0000 16-13-13-03-0000 16-13-13-03-0000 16-13-13-03-0000 16-13-13-03-0000 16-11-108-00000 16-11-108-00000 16-11-408-067-00000 16-10-406-038-0000 16-10-406-038-0000 | 2128 W OGDEN AVE 2126 W OGDEN AVE 2134 W OGDEN AVE 4054 W CARROLL AVE 44 N LATROBE AVE 223 N LATROBE AVE 152 N LAPORTE AVE 152 N LAPORTE AVE 152 N LAPORTE AVE 153 W ERIE ST 1733 W ERIE ST 1733 W ERIE ST 1733 W ERIE ST 1739 N CICERO AVE 2738 W LEXINGTON ST 3530 W ADAMS ST 1115 S ALBANY AVE 20 S SACRAMENTO BLVD 30 S SACRAMENTO BLVD 1413 S ASHLAND AVE 3048 W ROOSEVELT RD 43 S ALBANY AVE 1128 S SACRAMENTO BLVD 1140 S RICHMOND ST 4359 W MONNOE ST 4318 W WILCOX ST 4110 W WILCOX ST 4218 W JACKSON BLVD 2850 W FLOURNOY ST 2810 W ROOSEVELT RD 334 S HAMILIN BLVD 148 S WHIPPLE ST 158 W WILCOX ST 159 W JACKSON BLVD 148 S WHIPPLE ST 159 W GOOSEVELT RD 150 W JACKSON BLVD 148 S WHIPPLE ST 150 W GLADVS AVE 271 N PULASKI RD 16028 W MAYPOLE AVE 1628 W WALKE ST 1118 W LAKE ST 16124 W LAKE ST | Owned by City Y Owned by City S | PD 30 PD 30 RS-3 RS-3 RS-3 RT-4 RS-3 RS-3 RT-4 RS-3 RS-3 RT-4 RT-4 RT-4 RT-4 RT-4 RT-4 RT-4 RT-4 | 28 WEST GARFIELD PARK 28 NEAR WEST SIDE 28 NEAR WEST SIDE 28 NEAR WEST SIDE 28 WEST GARRIELD PARK 28 AUSTIN 29 AUSTIN 20 AUSTIN 20 AUSTIN 20 AUSTIN 21 AUSTIN 22 AUSTIN 23 AUSTIN 24 AUSTIN 25 AUSTIN 26 AUSTIN 27 AUSTIN 28 EAST GARFIELD PARK 28 NORTH LAWNDALE 28 EAST GARFIELD PARK 29 NORTH LAWNDALE 20 NORTH LAWNDALE 20 NORTH LAWNDALE 21 WEST GARFIELD PARK 22 WEST GARFIELD PARK 23 WEST GARFIELD PARK 24 WEST GARFIELD PARK 25 WEST GARFIELD PARK 26 WEST GARFIELD PARK 27 EAST GARFIELD PARK 28 WEST GARFIELD PARK 28 WEST GARFIELD PARK 29 NORTH LAWNDALE 20 NORTH LAWNDALE 21 WEST GARFIELD PARK 22 EAST GARFIELD PARK 23 REAT GARFIELD PARK 24 EAST GARFIELD PARK 25 EAST GARFIELD PARK 26 EAST GARFIELD PARK 27 EAST GARFIELD PARK 28 WEST GARFIELD PARK 28 WEST GARFIELD PARK 29 WEST GARFIELD PARK 29 WEST GARFIELD PARK 20 REAT GARFIELD PARK 21 EAST GARFIELD PARK 22 EAST GARFIELD PARK 23 WEST GARFIELD PARK 24 WEST GARFIELD PARK 25 WEST GARFIELD PARK 26 WEST GARFIELD PARK 27 EAST GARFIELD PARK 28 WEST GA | Unverified Partially Verified Partially Verified Partially Verified Verified Verified Unverified | 4/11/2003 |
| 17-18-320-067-0000 17-18-320-030-0000 17-18-320-030-0000 15-10-403-017-0000 16-09-323-022-0000 16-09-313-004-0000 16-10-100-036-0000 16-10-100-036-0000 16-10-106-010-0000 16-10-106-010-0000 16-10-138-001-0000 16-13-3404-027-0000 16-13-3404-027-0000 16-13-326-006-0000 16-13-326-006-0000 16-13-326-006-0000 16-13-326-006-0000 16-13-326-006-0000 16-13-327-028-0000 16-13-328-009-0000 16-13-328-009-0000 16-15-204-001-0000 16-15-210-028-0000 16-15-210-028-0000 16-15-210-028-0000 16-15-210-028-0000 16-15-11-028-0000 16-15-11-028-0000 16-15-11-028-0000 16-15-11-028-0000 16-15-11-028-0000 16-15-11-028-0000 16-11-10-06-00000 16-15-11-06-06-0000 16-11-10-06-00000 16-11-10-06-00000 16-11-10-06-00000 16-11-10-06-00000 16-11-10-06-000000 16-11-10-06-038-00000 16-11-10-06-038-00000 16-11-10-06-038-00000 16-11-11-05-000000 16-11-11-05-000000 16-11-11-05-000000 | 2128 W OGDEN AVE 2126 W OGDEN AVE 2134 W OGDEN AVE 4054 W CARROLL AVE 44 N LATROBE AVE 223 N LATROBE AVE 122 N LAPORTE AVE 152 N LAPORTE AVE 4700 W SUPERIOR ST 4655 W HURON ST 4735 W ERIE ST 4733 W ERIE ST 179 N CICERO AVE 2738 W LEXINGTON ST 3530 W ADAMS ST 1115 S ALBANY AVE 20 S SACRAMENTO BLVD 304 S SACRAMENTO BLVD 1413 S ASHLAND AVE 3048 W ROOSEVELT RD 43 S ALBANY AVE 1128 S SACRAMENTO BLVD 1140 S RICHMOND ST 4359 W MONROE ST 4318 W WILCOX ST 4010 W WILCOX ST 4010 W WILCOX ST 4011 W WILCOX ST 4018 W ADAMS ST 4218 W JACKSON BLVD 1880 W FLOURNOY ST 2810 W ROOSEVELT RD 334 S HAMLIN BLVD 3108 W JACKSON BLVD 1881 W JACKSON BLVD 1883 W HOURNOY ST 2810 W ROOSEVELT RD 334 S HAMLIN BLVD 3108 W JACKSON BLVD 1881 W JACKSON BLVD 1882 W JACKSON BLVD 1883 W HIPPLE ST 4156 W GLADYS AVE 271 N PULASKI RD 4028 W MAYPOLE AVE 3262 W WALNUT ST 4118 W LAKE ST 41218 W LAKE ST | Owned by City Y Owned by City - | PD 30 PD 30 RS-3 RS-3 RS-3 RT-4 RS-3 RT-4 RS-3 RT-4 RT-4 RT-4 RT-4 RT-4 RT-4 RT-4 RT-4 | 28 WEST GARFIELD PARK 28 NEAR WEST SIDE 28 NEAR WEST SIDE 28 NEAR WEST SIDE 28 WEST GARFIELD PARK 28 AUSTIN 29 AUSTIN 20 AUSTIN 20 AUSTIN 20 AUSTIN 21 AUSTIN 22 AUSTIN 23 AUSTIN 24 AUSTIN 25 AUSTIN 26 AUSTIN 27 AUSTIN 28 AUSTIN 28 EAST GARFIELD PARK 28 EAST GARFIELD PARK 28 EAST GARFIELD PARK 29 NORTH LAWNDALE 20 NORTH LAWNDALE 21 NORTH LAWNDALE 22 NORTH LAWNDALE 23 NORTH LAWNDALE 24 NORTH LAWNDALE 25 NORTH LAWNDALE 26 NORTH LAWNDALE 27 NORTH LAWNDALE 28 WEST GARFIELD PARK 28 WEST GARFIELD PARK 29 WEST GARFIELD PARK 20 WEST GARFIELD PARK 21 WEST GARFIELD PARK 22 EAST GARFIELD PARK 23 WEST GARFIELD PARK 24 EAST GARFIELD PARK 25 EAST GARFIELD PARK 26 WEST GARFIELD PARK 27 WEST GARFIELD PARK 28 WEST GARFIELD PARK 29 WEST GARFIELD PARK 29 WEST GARFIELD PARK 29 WEST GARFIELD PARK 20 WEST GARFIELD PARK 29 WEST GARFIELD PARK 20 WEST | Unverified Partially Verified Partially Verified Partially Verified Verified Verified Unverified Verified Verified Verified Verified Unverified | 4/11/2003 |
| 17-18-320-067-0000 17-18-320-030-0000 17-18-320-039-0000 16-10-403-017-0000 16-09-323-022-0000 16-09-313-004-0000 16-10-100-036-0000 16-10-100-036-0000 16-10-106-010-0000 16-10-106-010-0000 16-13-102-0000 16-13-302-0000 16-13-326-006-0000 16-13-326-006-0000 16-13-326-006-0000 16-13-326-006-0000 16-13-326-006-0000 16-13-326-006-0000 16-13-326-006-0000 16-13-326-006-0000 16-13-326-006-0000 16-13-326-006-0000 16-13-326-006-0000 16-13-326-006-0000 16-13-326-006-0000 16-13-328-009-0000 16-15-204-010-0000 16-15-204-010-0000 16-15-213-027-0000 16-15-213-027-0000 16-15-213-026-0000 16-15-13-10-0000 16-15-13-10-0000 16-13-13-03-0000 16-13-13-03-0000 16-13-13-03-0000 16-13-13-03-0000 16-13-13-03-0000 16-13-13-03-0000 16-13-13-03-0000 16-13-13-03-0000 16-11-108-00000 16-11-108-00000 16-11-408-067-00000 16-10-406-038-0000 16-10-406-038-0000 | 2128 W OGDEN AVE 2126 W OGDEN AVE 2134 W OGDEN AVE 4054 W CARROLL AVE 44 N LATROBE AVE 223 N LATROBE AVE 152 N LAPORTE AVE 152 N LAPORTE AVE 152 N LAPORTE AVE 153 W ERIE ST 1733 W ERIE ST 1733 W ERIE ST 1733 W ERIE ST 1739 N CICERO AVE 2738 W LEXINGTON ST 3530 W ADAMS ST 1115 S ALBANY AVE 20 S SACRAMENTO BLVD 30 S SACRAMENTO BLVD 1413 S ASHLAND AVE 3048 W ROOSEVELT RD 43 S ALBANY AVE 1128 S SACRAMENTO BLVD 1140 S RICHMOND ST 4359 W MONNOE ST 4318 W WILCOX ST 4110 W WILCOX ST 4218 W JACKSON BLVD 2850 W FLOURNOY ST 2810 W ROOSEVELT RD 334 S HAMILIN BLVD 148 S WHIPPLE ST 158 W WILCOX ST 159 W JACKSON BLVD 148 S WHIPPLE ST 159 W GOOSEVELT RD 150 W JACKSON BLVD 148 S WHIPPLE ST 150 W GLADVS AVE 271 N PULASKI RD 16028 W MAYPOLE AVE 1628 W WALKE ST 1118 W LAKE ST 16124 W LAKE ST | Owned by City Y Owned by City S | PD 30 PD 30 RS-3 RS-3 RS-3 RT-4 RS-3 RS-3 RT-4 RS-3 RS-3 RT-4 RT-4 RT-4 RT-4 RT-4 RT-4 RT-4 RT-4 | 28 WEST GARFIELD PARK 28 NEAR WEST SIDE 28 NEAR WEST SIDE 28 NEAR WEST SIDE 28 WEST GARRIELD PARK 28 AUSTIN 29 AUSTIN 20 AUSTIN 20 AUSTIN 20 AUSTIN 21 AUSTIN 22 AUSTIN 23 AUSTIN 24 AUSTIN 25 AUSTIN 26 AUSTIN 27 AUSTIN 28 EAST GARFIELD PARK 28 NORTH LAWNDALE 28 EAST GARFIELD PARK 29 NORTH LAWNDALE 20 NORTH LAWNDALE 20 NORTH LAWNDALE 21 WEST GARFIELD PARK 22 WEST GARFIELD PARK 23 WEST GARFIELD PARK 24 WEST GARFIELD PARK 25 WEST GARFIELD PARK 26 WEST GARFIELD PARK 27 EAST GARFIELD PARK 28 WEST GARFIELD PARK 28 WEST GARFIELD PARK 29 NORTH LAWNDALE 20 NORTH LAWNDALE 21 WEST GARFIELD PARK 22 EAST GARFIELD PARK 23 REAT GARFIELD PARK 24 EAST GARFIELD PARK 25 EAST GARFIELD PARK 26 EAST GARFIELD PARK 27 EAST GARFIELD PARK 28 WEST GARFIELD PARK 28 WEST GARFIELD PARK 29 WEST GARFIELD PARK 29 WEST GARFIELD PARK 20 REAT GARFIELD PARK 21 EAST GARFIELD PARK 22 EAST GARFIELD PARK 23 WEST GARFIELD PARK 24 WEST GARFIELD PARK 25 WEST GARFIELD PARK 26 WEST GARFIELD PARK 27 EAST GARFIELD PARK 28 WEST GA | Unverified Partially Verified Partially Verified Partially Verified Verified Verified Unverified | 4/11/2003 |
| 17-18-320-067-0000 17-18-320-030-0000 17-18-320-030-0000 15-10-403-017-0000 16-09-323-022-0000 16-09-313-004-0000 16-10-100-036-0000 16-10-100-036-0000 16-10-106-010-0000 16-10-106-010-0000 16-10-138-001-0000 16-13-3404-027-0000 16-13-3404-027-0000 16-13-326-006-0000 16-13-326-006-0000 16-13-326-006-0000 16-13-326-006-0000 16-13-326-006-0000 16-13-327-028-0000 16-13-328-009-0000 16-13-328-009-0000 16-15-204-001-0000 16-15-210-028-0000 16-15-210-028-0000 16-15-210-028-0000 16-15-210-028-0000 16-15-11-028-0000 16-15-11-028-0000 16-15-11-028-0000 16-15-11-028-0000 16-15-11-028-0000 16-15-11-028-0000 16-11-10-06-00000 16-15-11-06-06-0000 16-11-10-06-00000 16-11-10-06-00000 16-11-10-06-00000 16-11-10-06-00000 16-11-10-06-000000 16-11-10-06-038-00000 16-11-10-06-038-00000 16-11-10-06-038-00000 16-11-11-05-000000 16-11-11-05-000000 16-11-11-05-000000 | 2128 W OGDEN AVE 2126 W OGDEN AVE 2134 W OGDEN AVE 4054 W CARROLL AVE 44 N LATROBE AVE 223 N LATROBE AVE 122 N LAPORTE AVE 152 N LAPORTE AVE 4700 W SUPERIOR ST 4655 W HURON ST 4735 W ERIE ST 4733 W ERIE ST 179 N CICERO AVE 2738 W LEXINGTON ST 3530 W ADAMS ST 1115 S ALBANY AVE 20 S SACRAMENTO BLVD 304 S SACRAMENTO BLVD 1413 S ASHLAND AVE 3048 W ROOSEVELT RD 43 S ALBANY AVE 1128 S SACRAMENTO BLVD 1140 S RICHMOND ST 4359 W MONROE ST 4318 W WILCOX ST 4010 W WILCOX ST 4010 W WILCOX ST 4011 W WILCOX ST 4018 W ADAMS ST 4218 W JACKSON BLVD 1880 W FLOURNOY ST 2810 W ROOSEVELT RD 334 S HAMLIN BLVD 3108 W JACKSON BLVD 1881 W JACKSON BLVD 1883 W HOURNOY ST 2810 W ROOSEVELT RD 334 S HAMLIN BLVD 3108 W JACKSON BLVD 1881 W JACKSON BLVD 1882 W JACKSON BLVD 1883 W HIPPLE ST 4156 W GLADYS AVE 271 N PULASKI RD 4028 W MAYPOLE AVE 3262 W WALNUT ST 4118 W LAKE ST 41218 W LAKE ST | Owned by City Y Owned by City - | PD 30 PD 30 RS-3 RS-3 RS-3 RT-4 RS-3 RT-4 RS-3 RT-4 RT-4 RT-4 RT-4 RT-4 RT-4 RT-4 RT-4 | 28 WEST GARFIELD PARK 28 NEAR WEST SIDE 28 NEAR WEST SIDE 28 NEAR WEST SIDE 28 WEST GARFIELD PARK 28 AUSTIN 29 AUSTIN 20 AUSTIN 20 AUSTIN 20 AUSTIN 21 AUSTIN 22 AUSTIN 23 AUSTIN 24 AUSTIN 25 AUSTIN 26 AUSTIN 27 AUSTIN 28 AUSTIN 28 EAST GARFIELD PARK 28 EAST GARFIELD PARK 28 EAST GARFIELD PARK 29 NORTH LAWNDALE 20 NORTH LAWNDALE 21 NORTH LAWNDALE 22 NORTH LAWNDALE 23 NORTH LAWNDALE 24 NORTH LAWNDALE 25 NORTH LAWNDALE 26 NORTH LAWNDALE 27 NORTH LAWNDALE 28 WEST GARFIELD PARK 28 WEST GARFIELD PARK 29 WEST GARFIELD PARK 20 WEST GARFIELD PARK 21 WEST GARFIELD PARK 22 EAST GARFIELD PARK 23 WEST GARFIELD PARK 24 EAST GARFIELD PARK 25 EAST GARFIELD PARK 26 WEST GARFIELD PARK 27 WEST GARFIELD PARK 28 WEST GARFIELD PARK 29 WEST GARFIELD PARK 29 WEST GARFIELD PARK 29 WEST GARFIELD PARK 20 WEST GARFIELD PARK 29 WEST GARFIELD PARK 20 WEST | Unverified Partially Verified Partially Verified Partially Verified Verified Verified Unverified Verified Verified Verified Verified Unverified | 4/11/2003 |
| 17-18-320-067-0000 17-18-320-030-0000 17-18-320-039-0000 16-10-403-017-0000 16-09-323-022-0000 16-09-313-004-0000 16-09-416-023-0000 16-10-106-003-0000 16-10-106-009-0000 16-10-106-009-0000 16-13-3404-027-0000 16-13-3404-027-0000 16-13-326-006-0000 16-13-326-006-0000 16-13-326-038-0000 16-13-326-038-0000 16-13-326-038-0000 16-13-326-038-0000 16-13-326-038-0000 16-13-326-038-0000 16-13-326-038-0000 16-13-328-029-0000 16-13-328-029-0000 16-13-328-029-0000 16-15-204-037-0000 16-15-204-037-0000 16-15-213-037-0000 16-13-3114-038-0000 16-13-3114-038-0000 16-13-3105-004-0000 16-13-13105-004-0000 16-13-13105-004-0000 16-13-13105-004-0000 16-11-3105-004-0000 16-11-3105-004-0000 16-11-3105-004-0000 16-11-410-06-038-0000 16-11-410-06-038-0000 16-11-410-07-0000 16-11-410-07-0000 16-11-410-07-0000 16-11-410-07-0000 16-11-410-07-0000 16-11-410-07-0000 16-11-410-07-0000 16-11-410-07-0000 16-11-410-07-0000 16-11-410-07-0000 | 2128 W OGDEN AVE 2126 W OGDEN AVE 2134 W OGDEN AVE 4054 W CARROLL AVE 44 N LATROBE AVE 223 N LATROBE AVE 152 N LAPORTE AVE 152 N LAPORTE AVE 152 N LAPORTE AVE 152 N LAPORTE AVE 153 W ERIE ST 179 N CICERO AVE 2738 W ERIE ST 179 N CICERO AVE 2738 W LEXINGTON ST 3530 W ADAMS ST 1115 S ALBANY AVE 20 S SACRAMENTO BLVD 30 S SACRAMENTO BLVD 1413 S ASHLAND AVE 3048 W ROOSEVELT RD 43 S ALBANY AVE 1128 S SACRAMENTO BLVD 1140 S RICHMOND ST 4359 W MONROE ST 4318 W WILCOX ST 4010 W MONROE ST 4318 W JACKSON BLVD 2850 W FLOURNOY ST 2810 W ROOSEVELT RD 334 S HAMILIN BLVD 148 S WHIPPLE ST 166 W GLADYS AVE 271 N PULASKI RD 4028 W MAYPOLE AVE 4250 W MAYPOLE AVE 4250 W MAYPOLE AVE 4250 W WALPUT ST 4118 W LAKE ST 4118 W LAKE ST 4121 N KEDZIE AVE | Owned by City Y Owned by City S | PD 30 PD 30 PD 30 RS-3 RS-3 RS-3 RT-4 RS-3 RS-3 RT-4 RS-3 RS-2 RT-4 RT-4 PD 896 C1-3 RT-4 RT-4 RT-4 RT-4 RT-4 RT-4 RT-4 RT-4 | 28 WEST GARFIELD PARK 28 NEAR WEST SIDE 28 NEAR WEST SIDE 28 NEAR WEST SIDE 28 NEAR WEST SIDE 28 WEST GARFIELD PARK 28 AUSTIN 28 EAST GARFIELD PARK 28 EAST GARFIELD PARK 28 EAST GARFIELD PARK 28 EAST GARFIELD PARK 28 NORTH LAWNDALE 28 EAST GARFIELD PARK 28 NORTH LAWNDALE 28 EAST GARFIELD PARK 28 WEST GARFIELD PARK 28 EAST GARFIELD PARK 28 EAST GARFIELD PARK 28 EAST GARFIELD PARK 28 WEST GARFIELD PARK 28 EAST GARFIELD PARK 28 EAST GARFIELD PARK 28 EAST GARFIELD PARK 28 WEST GARFIELD PARK 29 WEST GARFIELD PARK 29 WEST GARFIELD PARK 20 WEST GARFIELD P | Unverified Partially Verified Partially Verified Partially Verified Verified Verified Unverified | 4/11/2003 |
| 17-18-320-067-0000 17-18-320-030-0000 17-18-320-039-0000 16-10-403-017-0000 16-09-323-022-0000 16-09-313-004-0000 16-10-100-036-0000 16-10-100-036-0000 16-10-106-010-0000 16-10-106-010-0000 16-13-102-0000 16-13-304-027-0000 16-13-3102-027-0000 16-13-3102-027-0000 16-13-326-006-0000 16-13-326-006-0000 16-13-326-006-0000 16-13-326-006-0000 16-13-326-006-0000 16-13-326-006-0000 16-13-326-006-0000 16-13-326-006-0000 16-13-326-006-0000 16-13-326-006-0000 16-13-326-006-0000 16-13-326-006-0000 16-15-204-010-0000 16-15-204-011-0000 16-15-204-011-0000 16-15-213-0000 16-15-13-10-0000 16-15-13-10-0000 16-15-13-10-0000 16-11-11-036-0000 16-11-11-036-0000 16-11-11-036-0000 16-11-11-036-0000 16-11-14-08-070-0000 16-11-14-08-070-0000 16-11-413-05-070-0000 16-11-413-05-070-0000 16-11-413-05-070-0000 16-11-413-05-070-0000 16-11-413-05-070-0000 16-11-413-05-0000 16-11-413-05-00000 16-11-413-05-00000 16-11-413-05-00000 16-11-413-05-00000 16-11-413-05-00000 16-11-413-05-00000 16-11-413-05-00000 16-11-413-05-00000 16-11-413-05-00000 16-11-413-05-00000 16-11-413-05-00000 16-11-413-05-00000 16-11-413-05-00000 16-11-413-05-00000 16-11-413-05-00000 16-11-413-05-00000 16-11-413-05-00000 16-11-413-05-00000 16-11-413-05-00000 16-11-413-05-00000 16-11-413-05-00000 | 2128 W OGDEN AVE 2126 W OGDEN AVE 2134 W OGDEN AVE 4054 W CARROLL AVE 44 N LATROBE AVE 223 N LATROBE AVE 152 N LAPORTE AVE 152 N LAPORTE AVE 152 N LAPORTE AVE 153 W ERIE ST 1733 W ERIE ST 1733 W ERIE ST 1733 W ERIE ST 1733 W LEXINGTON ST 3530 W ADAMS ST 1115 S ALBANY AVE 20 S SACRAMENTO BLVD 30 S SACRAMENTO BLVD 1413 S ASHLAND AVE 3048 W ROOSEVELT RD 43 S ALBANY AVE 1128 S SACRAMENTO BLVD 1140 S RICHMOND ST 4359 W MONNOE ST 4318 W WILCOX ST 4318 W WILCOX ST 4318 W JACKSON BLVD 2850 W FLOURNOY ST 2810 W | Owned by City Y Owned by City S | PD 30 PD 30 RS-3 RS-3 RS-3 RT-4 RS-3 RT-4 RS-3 RT-4 RT-4 RT-4 RT-4 RT-4 RT-4 RT-4 RT-4 | 28 WEST GARFIELD PARK 28 NEAR WEST SIDE 28 NEAR WEST SIDE 28 NEAR WEST SIDE 28 NEAR WEST SIDE 28 WEST GARRIELD PARK 28 AUSTIN 28 EAST GARFIELD PARK 28 NORTH LAWNDALE 28 EAST GARFIELD PARK 28 NORTH LAWNDALE 28 NORTH LAWNDALE 28 WEST GARFIELD PARK 28 AUST GARFIELD PARK 28 AUST GARFIELD PARK 28 AUST GARFIELD PARK 28 AUST GARFIELD PARK 28 EAST GARFIELD PARK 28 EAST GARFIELD PARK 28 EAST GARFIELD PARK 28 WEST GARFIELD PARK 29 WEST GARFIELD PARK 29 WEST GARFIELD PARK 29 WEST GARFIELD PARK 20 WEST GARFIELD PARK 20 WEST GARFIE | Unverified Partially Verified Partially Verified Partially Verified Verified Verified Unverified | 4/11/2003 |

| 16-15-115-026-0000 | 4450 W JACKSON BLVD | Owned by City | - | RT-4 | 28 WEST GARFIELD PARK | Unverified | - |
|--------------------|-----------------------------------|---------------|---|---------|------------------------|--------------------|--------------|
| 16-14-220-017-0000 | 324 S SPAULDING AVE | Owned by City | - | RM-5 | 28 EAST GARFIELD PARK | Unverified | |
| 16-15-103-016-0000 | 4458 W MONROE ST | | - | RT-4 | 28 WEST GARFIELD PARK | Unverified | |
| 16-16-208-009-0000 | 4853 W ADAMS ST | | - | RT-4 | 28 AUSTIN | Unverified | - |
| 16-12-328-011-0000 | 3127 W WARREN BLVD | Owned by City | _ | RM-5 | 28 EAST GARFIELD PARK | Unverified | _ |
| 16-10-420-036-0000 | 4124 W WASHINGTON BLVD | Owned by City | _ | RT-4 | 28 WEST GARFIELD PARK | Partially Verified | 5/12/1987 - |
| 16-11-413-050-0000 | 3212 W WASHINGTON BLVD | | - | B3-3 | 28 EAST GARFIELD PARK | | |
| | | | - | | | Partially Verified | 7/9/2018 - |
| 16-11-413-056-0000 | 3201 W MAYPOLE AVE | Owned by City | - | B3-3 | 28 EAST GARFIELD PARK | Verified | 8/17/2000 - |
| 16-10-417-022-0000 | 212 N PULASKI RD | Owned by City | - | B3-2 | 28 WEST GARFIELD PARK | Unverified | - |
| 16-10-417-006-0000 | 223 N KEYSTONE AVE | Owned by City | - | RT-4 | 28 WEST GARFIELD PARK | Unverified | - |
| 16-10-402-031-0000 | 4116 W CARROLL AVE | Owned by City | - | RS-3 | 28 WEST GARFIELD PARK | Unverified | - |
| 16-10-401-028-0000 | 4236 W CARROLL AVE | Owned by City | - | RS-3 | 28 WEST GARFIELD PARK | Unverified | - |
| 16-10-413-019-0000 | 218 N KILDARE AVE | Owned by City | - | RT-4 | 28 WEST GARFIELD PARK | Unverified | |
| 16-24-209-047-0000 | 2604 W OGDEN AVE | Owned by City | _ | PD 1430 | 28 NORTH LAWNDALE | Partially Verified | _ |
| 16-13-329-015-0000 | 1143 S RICHMOND ST | Owned by City | _ | C1-3 | 28 NORTH LAWNDALE | Verified | 1/27/1976 - |
| 16-13-331-015-0000 | 1143 S MOZART ST | Owned by City | _ | RT-4 | 28 NORTH LAWNDALE | Partially Verified | 9/25/1969 - |
| | 5056 W WASHINGTON BLVD | | | RT-4 | 28 AUSTIN | Unverified | 3/23/1303 |
| 16-09-422-019-0000 | | Owned by City | - | | | | - |
| 16-09-424-006-0000 | 4839 W WEST END AVE | Owned by City | - | RT-4 | 28 AUSTIN | Unverified | - |
| 16-09-425-030-0000 | 5132 W MADISON ST | Owned by City | - | B3-2 | 28 AUSTIN | Unverified | - |
| 16-10-105-003-0000 | 4651 W HURON ST | | - | M1-1 | 28 AUSTIN | Unverified | - |
| 16-10-106-011-0000 | 4731 W ERIE ST | Owned by City | - | RS-3 | 28 AUSTIN | Unverified | - |
| 16-10-318-005-0000 | 4739 W MAYPOLE AVE | Owned by City | - | RS-3 | 28 AUSTIN | Unverified | - |
| 17-19-213-043-0000 | 1802 W 14TH ST | Owned by City | - | PD 30 | 28 NEAR WEST SIDE | Verified | 8/1/1968 - |
| 16-09-403-032-0000 | 5152 W FULTON ST | Owned by City | - | B1-1 | 28 AUSTIN | Unverified | |
| 16-11-408-070-0000 | 3254 W WALNUT ST | Owned by City | - | RT-4 | 28 EAST GARFIELD PARK | Verified | 3/1/1978 - |
| 16-13-330-005-0000 | 1133 S FRANCISCO AVE | Owned by City | _ | RT-4 | 28 NORTH LAWNDALE | Unverified | - |
| 16-13-317-017-0000 | 3017 W ARTHINGTON ST | Owned by City | _ | RT-4 | 28 EAST GARFIELD PARK | Unverified | _ |
| 16-13-307-008-0000 | 2841 W FLOURNOY ST | | - | RT-4 | 28 EAST GARFIELD PARK | Unverified | |
| | 4013 W JACKSON BLVD | | | | | | |
| 16-15-219-017-0000 | | Owned by City | - | RT-4 | 28 WEST GARFIELD PARK | Unverified | - |
| 16-15-220-034-0000 | 4326 W VAN BUREN ST | Owned by City | - | RT-4 | 28 WEST GARFIELD PARK | Unverified | - |
| 16-15-224-030-0000 | 4336 W CONGRESS PKWY | Owned by City | - | RT-4 | 28 WEST GARFIELD PARK | Unverified | - |
| 16-13-309-002-0000 | 745 S ALBANY AVE | Owned by City | - | RT-4 | 28 EAST GARFIELD PARK | Unverified | - |
| 16-13-309-031-0000 | 3040 W POLK ST | Owned by City | - | RT-4 | 28 EAST GARFIELD PARK | Unverified | - |
| 16-14-206-002-0000 | 3359 W MONROE ST | Owned by City | - | RM-5 | 28 EAST GARFIELD PARK | Unverified | |
| 16-15-210-022-0000 | 4103 W WILCOX ST | Owned by City | _ | RT-4 | 28 WEST GARFIELD PARK | Unverified | _ |
| 16-15-210-042-0000 | 4106 W ADAMS ST | | _ | RT-4 | 28 WEST GARFIELD PARK | Unverified | _ |
| 16-15-211-029-0000 | 4046 W ADAMS ST | | _ | RT-4 | 28 WEST GARFIELD PARK | Unverified | |
| 16-13-331-008-0000 | 1123 S MOZART ST | Owned by City | | RT-4 | 28 NORTH LAWNDALE | Unverified | |
| 16-13-331-008-0000 | 1133 S MOZART ST | | | RT-4 | | | |
| | | Owned by City | - | | 28 NORTH LAWNDALE | Unverified | - |
| 16-13-331-013-0000 | 1135 S MOZART ST | Owned by City | - | RT-4 | 28 NORTH LAWNDALE | Unverified | - |
| 16-14-108-002-0000 | 3947 W JACKSON BLVD | Owned by City | - | B3-2 | 28 WEST GARFIELD PARK | Unverified | - |
| 16-15-214-002-0000 | 4153 W ADAMS ST | Owned by City | - | RT-4 | 28 WEST GARFIELD PARK | Unverified | |
| 16-15-217-043-0000 | 4206 W GLADYS AVE | Owned by City | - | RT-4 | 28 WEST GARFIELD PARK | Unverified | - |
| 16-15-217-044-0000 | 4200 W GLADYS AVE | Owned by City | - | RT-4 | 28 WEST GARFIELD PARK | Unverified | |
| 16-13-112-027-0000 | 3140 W JACKSON BLVD | Owned by City | - | RM-5 | 28 EAST GARFIELD PARK | Unverified | - |
| 16-15-123-004-0000 | 4531 W GLADYS AVE | Owned by City | _ | RT-4 | 28 WEST GARFIELD PARK | Unverified | _ |
| 16-14-113-004-0000 | 3839 W VAN BUREN ST | Owned by City | _ | RM-5 | 28 WEST GARFIELD PARK | Unverified | |
| 16-13-113-020-0000 | 140 S ALBANY AVE | Owned by City | | RT-4 | 28 EAST GARFIELD PARK | Unverified | |
| 16-13-331-031-0000 | 1144 S CALIFORNIA AVE | Owned by City | | C1-3 | 28 NORTH LAWNDALE | Verified | 8/10/1970 - |
| | | | - | | | | 8/10/1970 - |
| 16-11-411-066-0000 | 3334 W LAKE ST | Owned by City | - | M1-3 | 28 EAST GARFIELD PARK | Unverified | |
| 16-10-411-032-0000 | 4010 W MAYPOLE AVE | Owned by City | - | B3-2 | 28 WEST GARFIELD PARK | Partially Verified | 8/20/1976 - |
| 16-11-408-061-0000 | 3310 W WALNUT ST | Owned by City | - | RT-4 | 28 EAST GARFIELD PARK | Unverified | - |
| 16-11-408-062-0000 | 3308 W WALNUT ST | Owned by City | - | RT-4 | 28 EAST GARFIELD PARK | Unverified | - |
| 16-11-407-043-0000 | 3416 W WALNUT ST | Owned by City | - | RT-4 | 28 EAST GARFIELD PARK | Unverified | |
| 16-11-400-017-0000 | 3500 W CARROLL AVE | Owned by City | - | RT-4 | 28 EAST GARFIELD PARK | Partially Verified | 7/15/1981 - |
| 16-11-305-019-0000 | 256 N HARDING AVE | Owned by City | _ | M1-2 | 28 WEST GARFIELD PARK | Unverified | _ |
| 16-11-402-004-0000 | 3356 W CARROLL AVE | Owned by City | _ | M1-2 | 28 EAST GARFIELD PARK | Unverified | _ |
| 16-11-412-032-0000 | 3209 W LAKE ST | Owned by City | _ | C1-3 | 28 EAST GARFIELD PARK | Unverified | |
| 16-14-215-005-0000 | 3456 W FIFTH AVE | | | B3-3 | 28 EAST GARFIELD PARK | Unverified | |
| | | Owned by City | - | | | | - |
| 16-15-100-013-0000 | 4711 W MADISON ST | Owned by City | - | C2-2 | 28 AUSTIN | Unverified | - |
| 16-16-202-049-0000 | 22 S CICERO AVE | ,, | - | B3-2 | 28 AUSTIN | Unverified | - |
| 16-14-221-001-0000 | 339 S HOMAN AVE | | - | RM-5 | 28 EAST GARFIELD PARK | Unverified | - |
| 16-11-312-022-0000 | 3852 W MADISON ST | Owned by City | - | B3-3 | 28 WEST GARFIELD PARK | Unverified | - |
| 16-10-414-046-0000 | 204 N KEELER AVE | Owned by City | - | RT-4 | 28 WEST GARFIELD PARK | Unverified | |
| 16-24-207-033-0000 | 1347 S FAIRFIELD AVE | Owned by City | - | PD 49 | 28 NORTH LAWNDALE | Unverified | - |
| 16-10-406-008-0000 | 4141 W CARROLL AVE | Owned by City | - | RS-3 | 28 WEST GARFIELD PARK | Unverified | |
| 16-10-405-009-0000 | 4237 W CARROLL AVE | Owned by City | - | RS-3 | 28 WEST GARFIELD PARK | Unverified | - |
| 16-10-405-016-0000 | 4221 W CARROLL AVE | | _ | RS-3 | 28 WEST GARFIELD PARK | Unverified | _ |
| 16-11-405-042-0000 | 318 N KEDZIE AVE | Owned by City | _ | B3-2 | 28 EAST GARFIELD PARK | Partially Verified | 1/6/1989 - |
| 16-10-402-022-0000 | 4138 W CARROLL AVE | | - | RS-3 | 28 WEST GARFIELD PARK | Unverified | 1,0,1365 |
| 16-10-401-032-0000 | 4226 W CARROLL AVE | Owned by City | _ | RS-3 | 28 WEST GARFIELD PARK | Unverified | - |
| | | | | | | | |
| 17-17-113-004-0000 | 1228 W COTTAGE PL | | Υ | RM-5 | 28 NEAR WEST SIDE | Partially Verified | - |
| 16-24-207-034-0000 | 1351 S FAIRFIELD AVE | Owned by City | - | PD 49 | 28 NORTH LAWNDALE | Unverified | - |
| 16-24-207-074-0000 | 1364 S WASHTENAW AVE | Owned by City | - | PD 49 | 28 NORTH LAWNDALE | Unverified | - |
| 16-13-412-013-0000 | 2737 W POLK ST | | - | RT-4 | 28 EAST GARFIELD PARK | Verified | 5/22/1978 - |
| 16-11-411-052-0000 | 3207 W WALNUT ST | Owned by City | - | B3-2 | 28 EAST GARFIELD PARK | Verified | 3/24/1982 - |
| 16-11-411-002-0000 | 3355 W WALNUT ST | Owned by City | - | B3-3 | 28 EAST GARFIELD PARK | Partially Verified | 11/21/1972 - |
| 16-09-313-005-0000 | 221 N LATROBE AVE | Owned by City | - | RS-3 | 28 AUSTIN | Unverified | |
| 16-09-426-002-0000 | 5047 W WASHINGTON BLVD | Owned by City | - | RT-4 | 28 AUSTIN | Unverified | - |
| 16-10-103-039-0000 | 4602 W HURON ST | Owned by City | - | M1-1 | 28 AUSTIN | Unverified | _ |
| 16-10-327-018-0000 | 4401 W WEST END AVE | Owned by City | _ | RT-4 | 28 WEST GARFIELD PARK | Unverified | _ |
| 16-10-104-039-0000 | 4700 W ERIE ST | Owned by City | _ | RS-3 | 28 AUSTIN | Unverified | _ |
| 16-10-104-039-0000 | 4/00 W ERIE ST 4655 W HURON ST | | - | M1-1 | 28 AUSTIN 28 AUSTIN | Unverified | - |
| | | | - | | | | 40/44/4072 |
| 16-13-326-001-0000 | 1101 S ALBANY AVE | Owned by City | - | RT-4 | 28 NORTH LAWNDALE | Partially Verified | 10/11/1972 - |
| 17-19-213-039-0000 | 1812 W 14TH ST | Owned by City | - | PD 30 | 28 NEAR WEST SIDE | Verified | 5/28/1976 - |
| 16-09-400-013-0000 | 5158 W LAKE ST | , , | - | C1-3 | 28 AUSTIN | Unverified | - |
| 16-13-112-016-0000 | 3148 W JACKSON BLVD | | - | RM-5 | 28 EAST GARFIELD PARK | Unverified | - |
| 16-13-412-012-0000 | 2739 W POLK ST | Owned by City | - | RT-4 | 28 EAST GARFIELD PARK | Verified | 7/14/1975 - |
| 16-13-112-028-0000 | 3134 W JACKSON BLVD | Owned by City | - | RM-5 | 28 EAST GARFIELD PARK | Verified | 10/7/1997 - |
| 16-13-306-003-0000 | 705 S SACRAMENTO BLVD | Owned by City | - | RT-4 | 28 EAST GARFIELD PARK | Verified | 3/24/1982 - |
| 16-15-215-028-0000 | 4052 W JACKSON BLVD | | - | RT-4 | 28 WEST GARFIELD PARK | Partially Verified | 12/9/1975 - |
| 16-13-326-004-0000 | 1109 S ALBANY AVE | Owned by City | _ | RT-4 | 28 NORTH LAWNDALE | Partially Verified | 11/17/1969 - |
| | 1125 S FRANCISCO AVE | | _ | RT-4 | 28 NORTH LAWNDALE | Unverified | 11/11/1309 - |
| 16-13-330-002-0000 | | Owned by City | - | | | | - |
| 17-19-110-008-0000 | 1319 S HEATH AVE | Owned by City | | RS-3 | 28 NEAR WEST SIDE | Unverified | |
| 17-20-116-008-0000 | 1419 S ASHLAND AVE | | - | PD 896 | 28 NEAR WEST SIDE | Unverified | - |
| 16-13-107-014-0000 | 3137 W MONROE ST | Owned by City | - | RM-5 | 28 EAST GARFIELD PARK | Unverified | - |
| 16-13-326-026-0000 | 1122 S WHIPPLE ST | Owned by City | - | RT-4 | 28 NORTH LAWNDALE | Unverified | = = |
| 16-13-326-033-0000 | 1140 S WHIPPLE ST | Owned by City | - | RT-4 | 28 NORTH LAWNDALE | Unverified | |
| 16-13-101-018-0000 | 37 S ALBANY AVE | Owned by City | - | RT-4 | 28 EAST GARFIELD PARK | Unverified | |
| 16-15-132-049-0000 | 4436 W HARRISON ST | Owned by City | - | C1-2 | 28 WEST GARFIELD PARK | Unverified | - |
| 16-15-201-026-0000 | 4236 W MONROE ST | Owned by City | - | RT-4 | 28 WEST GARFIELD PARK | Unverified | - |
| | | | | | | | |
| | | | | | | | |

| 46 45 000 004 0000 | | | | | | |
|----------------------------------------------------------------------------------------------------------------------------------------------------------------------------------------------------------------------------------------------------------------------------------------------------------------------------------------------------------------------------------------------------------------------------------------------------------------------------------------------------------------------------------------------------------------------------------------------------------------------------------------------------------------------------------------------------------------------------------------------------------------------------------------------------------------------------------------------------------------------------------------------------------------------------------------------------------------------------------------------------------------------------------------------------------------------------------------------------------------------------------------------------------------------------------------------------------------------------------------------------------------------------------------|----------------------------------------------------------------------------------------------------------------------------------------------------------------------------------------------------------------------------------------------------------------------------------------------------------------------------------------------------------------------------------------------------------------------------------------------------------------------------------------------------------------------------------------------------------------------------------------------------------------------------------------------------------------------------------------------------------------------------------------------------------------------------------------------------------------------------------------------------------------------------------------------------------------------------------------------------------------------------------------------------------------------------------------------------------------------------------------------------------------------------------------------------------------------------------------------------------------------------------------------------------------------------------------------------------------------------------------------------------------------------------------------------------------------------------------------------------------------------------------------------------------------------------------------------------------------------|---------------------------------------------------------------------------------------------------------------------------------------------------------------------------------------------------------------------------------------------------------------------------------------------------------------------------------------------------------------------------------------------------------------------------------------------------------------------------------------------------------------------------------------------------------------------------------------------------------------------------------------------------------------------------------------------------------------------------------------------------------------------------------------------------------------------------------------------------------------------------------------------------------------------------------------------------------------------------------------------------------------------------------------------------------------------------------------------------------------------------------------------------------------------------------------------------------------------------------------------------------------------------------------------------------------------------|----------------------------------------------------------------------------------------------------------------------------------------------------------------------------------------------------------------------------------------------------------------------------------------------------------------------------------------------------------------------------------------------------------------------------------------------------------------------------------------------------------------------------------------------------------------------------------------------------------------------------------------------------------------------------------------------------------------------------------------------------------------------------------------------------------------------------------------------------------------------------------------------------------------------------------------------------------------------------------------------------------------------------------------------------------------------------------------------------------------------------------------------------------------------------------------------------------------------------------------------------------------------------------------------------------------------------------------------------------------------------------------------------------------------------------------------------------------------|--------------------------------------------------------------------------------------------------------------------------------------------------------------------------------------------------------------------------------------------------------------------------------------------------------------------------------------------------------------------------------------------------------------------------------------------------------------------------------------------------------------------------------------------------------------------------------------------------------------------------------------------------------------------------------------------------------------------------------------------------------------------------------------------------------------------------------------------------------------------------------------------------------------------------------------------------------------------------------------------------------------------------------------------------------------------------------------------------------------------------------------------------------------------------------------------------------------------------------------------------------------------------------------------------------------------------------------------------------------------------------------------------------------------------------------------------------------------------------------------------------------------------------------------------------------------------------------------------------------------------------------------------------------------------------------------------------------------------------------------------------------------------------------------------------------------------------------------------------------------------------------------------------------------------------------------------------------------------------------------------------------------------------------------------------------------------------------------------------------------------------|-----------------------------------------------------------------------------------------------------------------------------------------------------------------------------------------------------------------------------------------------------------------------------------------------------------------------------------------------------------------------------------------------------------------------------------------------------------------------------------------------------------------------------------------------------------------------------------------------------------------------------------------------------------------------------------------------------------------------------------------------------------------------------------------------------------------------------------------------------------------------------------------------------------------------------------------------------------|------------------------------------------------------------------------------------------------------------------------------------------------------------|
| 16-15-223-001-0000 | 4059 W GLADYS AVE | Owned by City - | RT-4 | 28 WEST GARFIELD PARK | Unverified | - |
| 16-14-106-006-0000 | 3927 W ADAMS ST | Owned by City - | RM-5 | 28 WEST GARFIELD PARK | Unverified | - |
| 16-15-205-028-0000 | 4240 W WILCOX ST | Owned by City - | RT-4 | 28 WEST GARFIELD PARK | Unverified | - |
| 16-15-208-029-0000 16-15-211-021-0000 | 4344 W ADAMS ST 4009 W WILCOX ST | Owned by City - | RT-4 RT-4 | 28 WEST GARFIELD PARK 28 WEST GARFIELD PARK | Unverified Unverified | |
| | | Owned by City - Owned by City - | RT-4 | | | |
| 16-13-331-007-0000 16-13-404-025-0000 | 1121 S MOZART ST 2742 W LEXINGTON ST | Owned by City - Owned by City - | RT-4 | 28 NORTH LAWNDALE 28 EAST GARFIELD PARK | Unverified Unverified | |
| 16-15-211-046-0000 | 4000 W ADAMS ST | Owned by City - | B3-2 | 28 WEST GARFIELD PARK | Unverified | |
| 16-15-214-026-0000 | 4148 W JACKSON BLVD | Owned by City - | RT-4 | 28 WEST GARFIELD PARK | Unverified | |
| 16-14-110-022-0000 | 3948 W VAN BUREN ST | Owned by City - | RM-5 | 28 WEST GARFIELD PARK | Unverified | |
| 16-13-400-018-0000 | 2716 W FLOURNOY ST | Owned by City - | RT-4 | 28 EAST GARFIELD PARK | Unverified | |
| 16-15-120-023-0000 | 323 S KILBOURN AVE | Owned by City - | RT-4 | 28 WEST GARFIELD PARK | Unverified | _ |
| 16-15-124-045-0000 | 356 S KOSTNER AVE | Owned by City - | RT-4 | 28 WEST GARFIELD PARK | Unverified | |
| 16-14-206-003-0000 | 3357 W MONROE ST | Owned by City - | RM-5 | 28 EAST GARFIELD PARK | Verified | 8/12/1969 - |
| 16-11-411-068-0000 | 3320 W LAKE ST | Owned by City - | M1-3 | 28 EAST GARFIELD PARK | Unverified | - |
| 16-11-410-035-0000 | 3426 W LAKE ST | Owned by City - | M1-3 | 28 EAST GARFIELD PARK | Unverified | - |
| 16-11-410-032-0000 | 3436 W LAKE ST | Owned by City - | M1-3 | 28 EAST GARFIELD PARK | Unverified | - |
| 16-11-410-013-0000 | 3431 W WALNUT ST | Owned by City - | RT-4 | 28 EAST GARFIELD PARK | Unverified | |
| 16-11-308-011-0000 | 3835 W MAYPOLE AVE | Owned by City - | RM-5 | 28 WEST GARFIELD PARK | Unverified | |
| 16-10-406-046-0000 | 4132 W LAKE ST | Owned by City - | PMD 9 | 28 WEST GARFIELD PARK | Verified | 1/25/1966 - |
| 16-13-307-023-0000 | 712 S CALIFORNIA AVE | Owned by City - | B3-2 | 28 EAST GARFIELD PARK | Verified | 1/14/1988 - |
| 16-11-409-023-0000 | 3536 W LAKE ST | Owned by City - | M1-3 | 28 EAST GARFIELD PARK | Verified | 12/7/1995 - |
| 16-11-411-077-0000 | 210 N KEDZIE AVE | Owned by City - | C1-3 | 28 EAST GARFIELD PARK | Unverified | |
| 16-11-411-056-0000 | 3356 W LAKE ST | Owned by City - | B3-3 | 28 EAST GARFIELD PARK | Unverified | |
| 16-11-411-074-0000 | 3256 W LAKE ST | Owned by City - | M1-3 | 28 EAST GARFIELD PARK | Verified | 11/16/1999 - |
| 16-11-411-060-0000 | 3348 W LAKE ST | Owned by City - | B3-3 | 28 EAST GARFIELD PARK | Unverified | - |
| 16-12-300-014-0000 16-11-400-016-0000 | 356 N KEDZIE AVE 344 N ST LOUIS AVE | Owned by City - | M1-2 RT-4 | 28 EAST GARFIELD PARK 28 EAST GARFIELD PARK | Unverified Unverified | |
| | | Owned by City - | | | | - |
| 16-11-402-005-0000 16-13-329-034-0000 | 3354 W CARROLL AVE 2916 W ROOSEVELT RD | Owned by City - Owned by City - | M1-2 C1-3 | 28 EAST GARFIELD PARK 28 NORTH LAWNDALE | Unverified Verified | 11/30/1999 - |
| 16-15-107-012-0000 | 4427 W MONROE ST | Owned by City - | RT-4 | 28 WEST GARFIELD PARK | Unverified | 11/30/1999 - |
| 16-10-424-014-0000 | 4115 W WASHINGTON BLVD | Owned by City - | RT-4 | 28 WEST GARFIELD PARK | Partially Verified | 2/18/1986 - |
| 16-11-310-019-0000 | 3815 W WEST END AVE | Owned by City - | RM-5 | 28 WEST GARFIELD PARK | Unverified | 2/10/1300 |
| 16-10-421-003-0000 | 129 N KARLOV AVE | Owned by City - | RT-4 | 28 WEST GARFIELD PARK | Unverified | |
| 16-11-308-015-0000 | 3825 W MAYPOLE AVE | Owned by City - | RM-5 | 28 WEST GARFIELD PARK | Partially Verified | 10/30/1980 - |
| 16-10-405-004-0000 | 4253 W CARROLL AVE | Owned by City - | RS-3 | 28 WEST GARFIELD PARK | Unverified | 10/30/1300 |
| 16-10-405-020-0000 | 4211 W CARROLL AVE | Owned by City - | RS-3 | 28 WEST GARFIELD PARK | Unverified | |
| 16-10-402-018-0000 | 4148 W CARROLL AVE | Owned by City - | RS-3 | 28 WEST GARFIELD PARK | Unverified | _ |
| 16-10-402-027-0000 | 4126 W CARROLL AVE | Owned by City - | RS-3 | 28 WEST GARFIELD PARK | Unverified | _ |
| 16-10-401-031-0000 | 4228 W CARROLL AVE | Owned by City - | RS-3 | 28 WEST GARFIELD PARK | Unverified | _ |
| 16-11-402-001-0000 | 353 N HOMAN AVE | Owned by City - | M1-2 | 28 EAST GARFIELD PARK | Unverified | _ |
| 17-18-320-041-0000 | 2138 W OGDEN AVE | Owned by City Y | PD 30 | 28 NEAR WEST SIDE | Partially Verified | |
| 17-18-320-040-0000 | 2136 W OGDEN AVE | Owned by City Y | PD 30 | 28 NEAR WEST SIDE | Partially Verified | |
| 17-18-309-070-0000 | 2131 W LEXINGTON ST | Owned by City Y | PD 30 | 28 NEAR WEST SIDE | Partially Verified | - |
| 17-18-309-067-0000 | 2133 W LEXINGTON ST | Owned by City Y | PD 30 | 28 NEAR WEST SIDE | Partially Verified | - |
| 16-24-207-037-0000 | 1359 S FAIRFIELD AVE | Owned by City - | PD 49 | 28 NORTH LAWNDALE | Unverified | - |
| 16-24-207-072-0000 | 1354 S WASHTENAW AVE | Owned by City - | PD 49 | 28 NORTH LAWNDALE | Unverified | - |
| 16-24-207-073-0000 | 1358 S WASHTENAW AVE | Owned by City - | PD 49 | 28 NORTH LAWNDALE | Unverified | |
| 17-18-320-068-0000 | 2132 W OGDEN AVE | Owned by City Y | PD 30 | 28 NEAR WEST SIDE | Partially Verified | - |
| 16-13-404-024-0000 | 2744 W LEXINGTON ST | Owned by City - | RT-4 | 28 EAST GARFIELD PARK | Verified | 11/27/1992 - |
| 16-09-315-026-0000 | 130 N LOTUS AVE | Owned by City - | RT-4 | | Unverified | |
| 10 05 515 020 0000 | 130 N LOTOS AVE | Owned by City | 101-4 | 28 AUSTIN | Uliverilleu | |
| 16-09-316-006-0000 | 149 N LOTUS AVE | Owned by City - | RS-3 | 28 AUSTIN 28 AUSTIN | Unverified | - |
| | | | | | | |
| 16-09-316-006-0000 | 149 N LOTUS AVE | Owned by City - | RS-3 | 28 AUSTIN | Unverified | |
| 16-09-316-006-0000 16-09-418-017-0000 | 149 N LOTUS AVE 166 N LA CROSSE AVE | Owned by City - Owned by City - | RS-3 RT-4 | 28 AUSTIN 28 AUSTIN | Unverified Unverified | |
| 16-09-316-006-0000 16-09-418-017-0000 16-10-103-040-0000 | 149 N LOTUS AVE 166 N LA CROSSE AVE 4604 W HURON ST | Owned by City - Owned by City - Owned by City - | RS-3 RT-4 M1-1 | 28 AUSTIN 28 AUSTIN 28 AUSTIN | Unverified Unverified Unverified | |
| 16-09-316-006-0000 16-09-418-017-0000 16-10-103-040-0000 16-10-326-040-0000 | 149 N LOTUS AVE 166 N LA CROSSE AVE 4604 W HURON ST 4502 W WASHINGTON BLVD 4645 W LAKE ST 4409 W LAKE ST | Owned by City - Owned by City - Owned by City - Owned by City - | RS-3 RT-4 M1-1 RT-4 | 28 AUSTIN 28 AUSTIN 28 AUSTIN 28 WEST GARFIELD PARK | Unverified Unverified Unverified Unverified Verified Unverified | 3/1/2000 |
| 16-09-316-006-0000 16-09-418-017-0000 16-10-103-040-0000 16-10-326-040-0000 16-10-311-008-0000 16-10-315-005-0000 | 149 N LOTUS AVE 166 N LA CROSSE AVE 4604 W HURON ST 4502 W WASHINGTON BLVD 4645 W LAKE ST 4409 W LAKE ST 4648 W MAYPOLE AVE | Owned by City - | RS-3 RT-4 M1-1 RT-4 PMD 9 PMD 9 M1-2 | 28 AUSTIN 28 AUSTIN 28 AUSTIN 28 WEST GARFIELD PARK 28 AUSTIN 28 WEST GARFIELD PARK 28 AUSTIN | Unverified Unverified Unverified Unverified Verified Unverified Unverified | - - |
| 16-09-316-006-0000 16-09-418-017-0000 16-10-103-040-0000 16-10-326-040-0000 16-10-311-008-0000 16-10-311-008-0000 16-10-315-005-0000 17-19-213-037-0000 | 149 N LOTUS AVE 166 N LA CROSSE AVE 4604 W HURON ST 4502 W WASHINGTON BLVD 4645 W LAKE ST 4409 W LAKE ST 4648 W MAYPOLE AVE 1816 W 14TH ST | Owned by City | RS-3 RT-4 M1-1 RT-4 PMD 9 PMD 9 M1-2 PD 30 | 28 AUSTIN 28 AUSTIN 28 AUSTIN 28 WEST GARFIELD PARK 28 AUSTIN 28 WEST GARFIELD PARK 28 AUSTIN 28 NEAR WEST SIDE | Unverified Unverified Unverified Unverified Verified Unverified Unverified Verified | 4/23/1968 - |
| 16-09-316-006-0000 16-09-418-017-0000 16-10-103-040-0000 16-10-326-040-0000 16-10-309-001-0000 16-10-311-008-0000 16-10-315-005-0000 17-19-213-037-0000 16-15-215-031-0000 | 149 N LOTUS AVE 166 N LA CROSSE AVE 4604 W HURON ST 4502 W WASHINGTON BLVD 4645 W LAKE ST 4648 W LAKE ST 4648 W MAYPOLE AVE 1816 W 14TH ST 4040 W JACKSON BLVD | Owned by City - | RS-3 RT-4 M1-1 RT-4 PMD 9 PMD 9 M1-2 PD 30 RT-4 | 28 AUSTIN 28 AUSTIN 28 AUSTIN 28 WEST GARFIELD PARK 28 AUSTIN 28 WEST GARFIELD PARK 28 AUSTIN 28 NEAR WEST SIDE 28 WEST GARFIELD PARK | Unverified Unverified Unverified Unverified Verified Unverified Unverified Verified Verified Verified | - - - 4/23/1968 - 8/16/1999 - |
| 16-09-316-006-0000 16-09-418-017-0000 16-10-103-040-0000 16-10-326-040-0000 16-10-309-001-0000 16-10-315-005-0000 17-19-213-037-0000 16-15-215-031-0000 16-13-313-005-0000 | 149 N LOTUS AVE 166 N LA CROSSE AVE 4604 W HURON ST 4502 W WASHINGTON BLVD 4645 W LAKE ST 46409 W LAKE ST 4648 W MAYPOLE AVE 1816 W 14TH ST 4040 W JACKSON BLVD 3049 W POLK ST | Owned by City | RS-3 RT-4 M1-1 RT-4 PMD 9 PMD 9 M1-2 PD 30 RT-4 RT-4 | 28 AUSTIN 28 AUSTIN 28 AUSTIN 28 WEST GARFIELD PARK 28 AUSTIN 28 WEST GARFIELD PARK 28 AUSTIN 28 NEAR WEST GARFIELD PARK 28 WEST GARFIELD PARK 28 WEST GARFIELD PARK 28 EAST GARFIELD PARK | Unverified Unverified Unverified Unverified Verified Unverified Unverified Verified Verified Verified Verified | - - 4/23/1968 - 8/16/1999 - 2/26/1991 - |
| 16-09-316-006-0000 16-09-418-017-0000 16-10-103-040-0000 16-10-326-040-0000 16-10-311-008-0000 16-10-311-008-0000 17-19-213-037-0000 16-15-215-031-0000 16-13-313-305-0000 16-10-403-018-0000 | 149 N LOTUS AVE 166 N LA CROSSE AVE 4604 W HURON ST 4502 W WASHINGTON BLVD 4645 W LAKE ST 4409 W LAKE ST 4648 W MAYPOLE AVE 1816 W 14TH ST 4040 W JACKSON BLVD 3049 W POLK ST 4052 W CARROLL AVE | Owned by City | RS-3 RT-4 M1-1 RT-4 PMD 9 PMD 9 M1-2 PD 30 RT-4 RT-4 RS-3 | 28 AUSTIN 28 AUSTIN 28 AUSTIN 28 WEST GARFIELD PARK 28 AUSTIN 28 WEST GARFIELD PARK 28 AUSTIN 28 NEAR WEST SIDE 28 WEST GARFIELD PARK 28 EAST GARFIELD PARK 28 EAST GARFIELD PARK 28 WEST GARFIELD PARK 28 WEST GARFIELD PARK | Unverified Unverified Unverified Unverified Verified Unverified Unverified Verified Verified Verified Verified Verified Verified | - 4/23/1968 - 8/16/1999 - 2/26/1991 - 10/30/1980 - |
| 16-09-316-006-0000 16-09-418-017-0000 16-10-103-040-0000 16-10-326-040-0000 16-10-309-001-0000 16-10-311-008-0000 16-10-315-005-0000 17-19-213-037-0000 16-13-313-005-0000 16-13-313-005-0000 16-10-403-018-0000 16-15-203-033-0000 | 149 N LOTUS AVE 166 N LA CROSSE AVE 4604 W HURON ST 4502 W WASHINGTON BLVD 4645 W LAKE ST 4648 W LAKE ST 4648 W MAYPOLE AVE 1816 W 14TH ST 4040 W JACKSON BLVD 3049 W POLK ST 4052 W CARROLL AVE 4012 W MONROE ST | Owned by City - | RS-3 RT-4 M1-1 RT-4 PMD 9 PMD 9 M1-2 PD 30 RT-4 RT-4 RS-3 RT-4 | 28 AUSTIN 28 AUSTIN 28 AUSTIN 28 WEST GARFIELD PARK 28 AUSTIN 28 WEST GARFIELD PARK 28 AUSTIN 28 NEAR WEST SIDE 28 WEST GARFIELD PARK 28 EAST GARFIELD PARK 28 WEST GARFIELD PARK 28 WEST GARFIELD PARK 28 WEST GARFIELD PARK | Unverified Unverified Unverified Unverified Verified Unverified Unverified Verified Verified Verified Verified Verified Verified | 4/23/1968 - 8/16/1999 - 2/26/1991 - 10/30/1980 - 7/10/1980 - |
| 16-09-316-006-0000 16-09-418-017-0000 16-10-9418-017-0000 16-10-326-040-0000 16-10-309-001-0000 16-10-315-005-0000 17-19-213-037-0000 16-13-313-005-0000 16-13-313-005-0000 16-15-215-031-0000 16-15-225-031-0000 16-15-225-031-0000 16-15-2220-018-0000 | 149 N LOTUS AVE 166 N LA CROSSE AVE 4604 W HURON ST 4502 W WASHINGTON BLVD 4645 W LAKE ST 46409 W LAKE ST 4648 W MAYPOLE AVE 1816 W 14TH ST 4040 W JACKSON BLVD 3049 W POLK ST 4052 W CARROLL AVE 4012 W MONROE ST 4311 W GLADYS AVE | Owned by City | RS-3 RT-4 M1-1 RT-4 PMD 9 PMD 9 M1-2 PD 30 RT-4 RT-4 RS-3 RT-4 | 28 AUSTIN 28 AUSTIN 28 AUSTIN 28 WEST GARFIELD PARK 28 AUSTIN 28 WEST GARFIELD PARK 28 AUSTIN 28 WEST GARFIELD PARK 28 AUSTIN 28 NEAR WEST GARFIELD PARK 28 WEST GARFIELD PARK | Unverified Unverified Unverified Unverified Verified Unverified Unverified Verified Verified Verified Verified Verified Verified Verified Verified Verified | - 4/23/1968 - 8/16/1999 - 2/26/1991 - 10/30/1980 - |
| 16-09-316-006-0000 16-09-418-017-0000 16-10-9418-017-0000 16-10-326-040-0000 16-10-309-001-0000 16-10-311-008-0000 16-10-315-005-0000 17-19-213-037-0000 16-15-215-031-0000 16-13-313-005-0000 16-15-203-033-0000 16-15-203-038-0000 17-17-113-051-0000 | 149 N LOTUS AVE 166 N LA CROSSE AVE 4604 W HURON ST 4502 W WASHINGTON BLVD 4645 W LAKE ST 4409 W LAKE ST 4409 W LAKE ST 4648 W MAYPOLE AVE 1816 W 14TH ST 4040 W JACKSON BLVD 3049 W POLK ST 4052 W CARROLL AVE 4012 W MONROE ST 4311 W GLADYS AVE 1251 W ADAMS ST | Owned by City | RS-3 RT-4 M1-1 RT-4 PMD 9 PMD 9 M1-2 PD 30 RT-4 RT-4 RS-3 RT-4 RT-4 M1-3 | 28 AUSTIN 28 AUSTIN 28 AUSTIN 28 WEST GARFIELD PARK 28 AUSTIN 28 WEST GARFIELD PARK 28 AUSTIN 28 NEAR WEST SIDE 28 WEST GARFIELD PARK 28 EAST GARFIELD PARK 28 WEST GARFIELD PARK 28 NEAR WEST SIDE | Unverified Unverified Unverified Unverified Verified Unverified Unverified Verified Verified Verified Verified Verified Verified Verified Unverified Verified Verified Unverified Unverified | 4/23/1968 - 8/16/1999 - 2/26/1991 - 10/30/1980 - 7/10/1980 - |
| 16-09-316-006-0000 16-09-418-017-0000 16-10-103-040-0000 16-10-326-040-0000 16-10-309-001-0000 16-10-311-008-0000 16-10-315-005-0000 17-19-213-037-0000 16-13-313-005-0000 16-13-313-005-0000 16-15-220-018-0000 16-15-220-018-0000 17-17-13-28-050-0000 17-17-328-050-0000 | 149 N LOTUS AVE 166 N LA CROSSE AVE 4604 W HURON ST 4502 W WASHINGTON BLVD 4645 W LAKE ST 4648 W LAKE ST 4648 W MAYPOLE AVE 1816 W 14TH ST 4040 W JACKSON BLVD 3049 W POLK ST 4052 W CARROLL AVE 4012 W MONROE ST 4311 W GLADYS AVE 1251 W ADAMS ST 1411 W FILLMORE ST | Owned by City | RS-3 RT-4 M1-1 RT-4 PMD 9 PMD 9 M1-2 PD 30 RT-4 RT-4 RS-3 RT-4 RT-4 RT-4 | 28 AUSTIN 28 AUSTIN 28 AUSTIN 28 WEST GARFIELD PARK 28 AUSTIN 28 WEST GARFIELD PARK 28 AUSTIN 28 NEAR WEST SIDE 28 WEST GARFIELD PARK 28 EAST GARFIELD PARK 28 WEST GARFIELD PARK 28 NEAR WEST SIDE 28 NEAR WEST SIDE | Unverified Unverified Unverified Unverified Verified Unverified Verified Unverified Unverified | 4/23/1968 - 8/16/1999 - 2/26/1991 - 10/30/1980 - 7/10/1980 - |
| 16-09-316-006-0000 16-09-418-017-0000 16-10-103-040-0000 16-10-326-040-0000 16-10-399-001-0000 16-10-315-005-0000 17-19-213-037-0000 16-13-313-005-0000 16-13-313-005-0000 16-15-220-018-0000 16-15-220-018-0000 17-17-173-805-00000 17-17-173-805-00000 17-17-173-805-00000 17-18-312-067-00000 | 149 N LOTUS AVE 166 N LA CROSSE AVE 4604 W HURON ST 4502 W WASHINGTON BLVD 46458 W LAKE ST 4648 W MAYPOLE AVE 181 EW 14TH ST 4040 W LAKESON BLVD 3049 W POLK ST 4052 W CARROLL AVE 4012 W MONROE ST 4311 W GLADYS AVE 1251 W ADAMS ST 1411 W FILLMORE ST 2126 W POLK ST | Owned by City | RS-3 RT-4 M1-1 RT-4 PMD 9 PMD 9 PM1-2 PD 30 RT-4 RT-4 RS-3 RT-4 RT-4 M1-3 RT-4 | 28 AUSTIN 28 AUSTIN 28 AUSTIN 28 WEST GARFIELD PARK 28 AUSTIN 28 WEST GARFIELD PARK 28 AUSTIN 28 WEST GARFIELD PARK 28 AUSTIN 28 NEAR WEST SIDE 28 WEST GARFIELD PARK 28 EAST GARFIELD PARK 28 WEST GARFIELD PARK 28 NEAR WEST SIDE 28 NEAR WEST SIDE 28 NEAR WEST SIDE | Unverified Unverified Unverified Unverified Verified Unverified Unverified Verified Verified Verified Verified Verified Verified Verified Unverified Unverified Unverified Unverified Unverified | 4/23/1968 - 8/16/1999 - 2/26/1991 - 10/30/1980 - 7/10/1980 - |
| 16-09-316-006-0000 16-09-418-017-0000 16-10-9418-017-0000 16-10-326-040-0000 16-10-309-001-0000 16-10-311-008-0000 16-10-315-005-0000 17-19-213-037-0000 16-15-215-031-0000 16-13-313-005-0000 16-15-203-033-0000 16-15-203-033-0000 16-17-17-132-051-0000 17-17-132-051-0000 17-17-328-050-0000 17-18-312-067-0000 16-13-311-008-0000 | 149 N LOTUS AVE 166 N LA CROSSE AVE 4604 W HURON ST 4502 W WASHINGTON BLVD 4645 W LAKE ST 4409 W LAKE ST 4409 W LAKE ST 4040 W JACKSON BLVD 3049 W POLK ST 4052 W CARROLL AVE 4012 W MONROE ST 4311 W GLADYS AVE 1251 W ADAMS ST 1411 W FILLMORE ST 1216 W POLK ST 2264 W LEXINGTON ST | Owned by City | RS-3 RT-4 M1-1 RT-4 PMD 9 PMD 9 M1-2 PD 30 RT-4 RS-3 RT-4 M1-3 RT-4 M1-3 RT-4 | 28 AUSTIN 28 AUSTIN 28 AUSTIN 28 WEST GARFIELD PARK 28 AUSTIN 28 WEST GARFIELD PARK 28 AUSTIN 28 WEST GARFIELD PARK 28 AUSTIN 28 NEAR WEST SIDE 28 WEST GARFIELD PARK 28 NEAR WEST SIDE 28 NEAR WEST SIDE 28 NEAR WEST SIDE 28 REAT WEST SIDE 28 EAST GARFIELD PARK | Unverified Unverified Unverified Unverified Verified Unverified Verified Verified Verified Verified Verified Verified Verified Verified Unverified Unverified Unverified Unverified Unverified Unverified Unverified | 4/23/1968 - 8/16/1999 - 2/26/1991 - 10/30/1980 - 7/10/1980 - |
| 16-09-316-006-0000 16-09-418-017-0000 16-10-103-040-0000 16-10-309-001-0000 16-10-319-001-0000 16-10-315-005-0000 17-19-213-037-0000 16-13-313-005-0000 16-13-313-005-0000 16-15-220-018-0000 16-15-220-018-0000 17-17-318-050-0000 17-18-312-067-0000 17-18-311-008-0000 16-13-311-008-0000 16-13-311-008-0000 | 149 N LOTUS AVE 166 N LA CROSSE AVE 4604 W HURON ST 4502 W WASHINGTON BLVD 4658 W LAKE ST 4648 W LAKE ST 4648 W MAYPOLE AVE 1816 W 14TH ST 4040 W JACKSON BLVD 3049 W POLK ST 4052 W CARROLL AVE 4012 W MONROE ST 4311 W GLADYS AVE 1251 W ADAMS ST 1411 W FILLMORE ST 1216 W POLK ST 3133 W MONROE ST | Owned by City | RS-3 RT-4 M1-1 RT-4 PMD 9 PMD 9 PMD 9 PD 30 RT-4 RT-4 RS-3 RT-4 RT-4 RT-4 PD 30 RT-4 | 28 AUSTIN 28 AUSTIN 28 AUSTIN 28 WEST GARFIELD PARK 28 AUSTIN 28 WEST GARFIELD PARK 28 AUSTIN 28 NEST GARFIELD PARK 28 EAST GARFIELD PARK 28 WEST GARFIELD PARK 28 WEST GARFIELD PARK 28 WEST GARFIELD PARK 28 WEST GARFIELD PARK 28 NEAR WEST SIDE 28 NEAR WEST SIDE 28 NEAR WEST SIDE 28 EAST GARFIELD PARK | Unverified Unverified Unverified Unverified Verified Unverified Verified Verified Verified Verified Verified Verified Verified Verified Unverified Unverified Unverified Unverified Unverified Unverified Unverified Unverified Unverified | 4/23/1968 - 8/16/1999 - 2/26/1991 - 10/30/1980 - 7/10/1980 - 8/20/1975 - |
| 16-09-316-006-0000 16-09-418-017-0000 16-10-9418-017-0000 16-10-326-040-0000 16-10-326-040-0000 16-10-315-005-0000 17-19-213-037-0000 16-13-313-005-0000 16-13-313-005-0000 16-13-313-005-0000 16-15-220-018-0000 17-17-113-051-0000 17-17-13-38-050-0000 17-18-312-067-0000 16-13-311-008-0000 16-13-311-008-0000 16-13-311-008-0000 16-13-311-008-0000 16-13-311-008-0000 17-19-213-012-0000 | 149 N LOTUS AVE 166 N LA CROSSE AVE 4604 W HURON ST 4502 W WASHINGTON BLVD 46458 W LAKE ST 4409 W LAKE ST 4648 W MAYPOLE AVE 181 EW 14TH ST 4040 W JACKSON BLVD 3049 W POLK ST 4052 W CARROLL AVE 4012 W MONROE ST 4311 W GLADYS AVE 1251 W ADAMS ST 1411 W FILLIMORE ST 2126 W POLK ST 2841 W LEXINGTON ST 3103 W MONROE ST 1827 W HASTINGS ST | Owned by City | RS-3 RT-4 M1-1 RT-4 PMD 9 PMD 9 M1-2 PD 30 RT-4 RS-3 RT-4 RT-4 RT-4 RT-4 RT-4 RT-4 RT-4 PD 30 RT-4 RT-4 RT-4 | 28 AUSTIN 28 AUSTIN 28 AUSTIN 28 WEST GARFIELD PARK 28 AUSTIN 28 WEST GARFIELD PARK 28 AUSTIN 28 WEST GARFIELD PARK 28 AUSTIN 28 NEAR WEST SIDE 28 WEST GARFIELD PARK 28 NEAR WEST SIDE 28 NEAR WEST SIDE 28 NEAR WEST SIDE 28 REAT WEST SIDE 28 EAST GARFIELD PARK | Unverified Unverified Unverified Unverified Verified Unverified Unverified Verified Verified Verified Verified Verified Verified Verified Unverified Unverified Unverified Unverified Unverified Unverified Unverified Unverified Verified Verified | 4/23/1968 - 8/16/1999 - 2/26/1991 - 10/30/1980 - 7/10/1980 - 8/20/1975 |
| 16-09-316-006-0000 16-09-418-017-0000 16-10-9418-017-0000 16-10-326-040-0000 16-10-326-040-0000 16-10-319-001-0000 16-10-315-005-0000 17-19-213-037-0000 16-15-215-031-0000 16-13-313-005-0000 16-15-203-033-0000 16-15-203-033-0000 16-15-200-018-0000 17-17-328-050-0000 17-17-328-050-0000 17-18-312-067-0000 16-13-311-008-0000 16-13-311-008-0000 16-13-311-008-0000 16-13-311-008-0000 16-13-3107-031-00000 17-19-213-012-00000 16-13-330-025-00000 | 149 N LOTUS AVE 166 N LA CROSSE AVE 4604 W HARON ST 4502 W WASHINGTON BLVD 4645 W LAKE ST 4409 W LAKE ST 4409 W LAKE ST 4409 W LAKE ST 4040 W JACKSON BLVD 3049 W POLK ST 4052 W CARROLL AVE 4012 W MONROE ST 4311 W GLADYS AVE 1251 W ADAMS ST 1411 W FILLMORE ST 1216 W POLK ST 2841 W LEXINGTON ST 3103 W MONROE ST 1827 W HASTINGS ST 1827 W HASTINGS ST 2844 W ROOSEVELT RD | Owned by City | RS-3 RT-4 M1-1 RT-4 PMD 9 PMD 9 PMD 9 PM1-2 PD 30 RT-4 RS-3 RT-4 M1-3 RT-4 PD 30 RT-4 RM-5 PD 50 RT-4 | 28 AUSTIN 28 AUSTIN 28 AUSTIN 28 WEST GARFIELD PARK 28 AUSTIN 28 WEST GARFIELD PARK 28 AUSTIN 28 NEAR WEST SIDE 28 WEST GARFIELD PARK 28 EAST GARFIELD PARK 28 WEST GARFIELD PARK 28 WEST GARFIELD PARK 28 WEST GARFIELD PARK 28 WEST GARFIELD PARK 28 NEAR WEST SIDE 28 NEAR WEST SIDE 28 NEAR WEST SIDE 28 EAST GARFIELD PARK 28 EAST GARFIELD PARK 28 EAST GARFIELD PARK 28 NEAR WEST SIDE 28 NORTH LAWNDALE | Unverified Unverified Unverified Unverified Verified Unverified Verified Verified Verified Verified Verified Verified Verified Verified Unverified Unverified Unverified Unverified Unverified Unverified Unverified Verified Verified Verified | 4/23/1968 - 8/16/1999 - 2/26/1991 - 10/30/1980 - 7/10/1980 - 8/20/1975 - |
| 16-09-316-006-0000 16-09-418-017-0000 16-10-9418-017-0000 16-10-326-040-0000 16-10-326-040-0000 16-10-315-005-0000 17-19-213-037-0000 16-13-313-005-0000 16-13-313-005-0000 16-13-313-005-0000 16-15-220-018-0000 17-17-113-051-0000 17-17-13-38-050-0000 17-18-312-067-0000 16-13-311-008-0000 16-13-311-008-0000 16-13-311-008-0000 16-13-311-008-0000 16-13-311-008-0000 17-19-213-012-0000 | 149 N LOTUS AVE 166 N LA CROSSE AVE 4604 W HURON ST 4502 W WASHINGTON BLVD 46458 W LAKE ST 4409 W LAKE ST 4648 W MAYPOLE AVE 181 EW 14TH ST 4040 W JACKSON BLVD 3049 W POLK ST 4052 W CARROLL AVE 4012 W MONROE ST 4311 W GLADYS AVE 1251 W ADAMS ST 1411 W FILLIMORE ST 2126 W POLK ST 2841 W LEXINGTON ST 3103 W MONROE ST 1827 W HASTINGS ST | Owned by City | RS-3 RT-4 M1-1 RT-4 PMD 9 PMD 9 M1-2 PD 30 RT-4 RS-3 RT-4 RT-4 RT-4 RT-4 RT-4 RT-4 RT-4 PD 30 RT-4 RT-4 RT-4 | 28 AUSTIN 28 AUSTIN 28 AUSTIN 28 WEST GARFIELD PARK 28 AUSTIN 28 WEST GARFIELD PARK 28 AUSTIN 28 WEST GARFIELD PARK 28 AUSTIN 28 NEAR WEST SIDE 28 WEST GARFIELD PARK 28 NEAR WEST SIDE 28 NEAR WEST SIDE 28 NEAR WEST SIDE 28 EAST GARFIELD PARK | Unverified Unverified Unverified Unverified Verified Unverified Unverified Verified Verified Verified Verified Verified Verified Verified Unverified Unverified Unverified Unverified Unverified Unverified Unverified Unverified Verified Verified | 4/23/1968 - 8/16/1999 - 2/26/1991 - 10/30/1980 - 7/10/1980 - 8/20/1975 |
| 16-09-316-006-0000 16-09-418-017-0000 16-10-103-040-0000 16-10-326-040-0000 16-10-309-001-0000 16-10-311-008-0000 16-10-315-005-0000 17-19-213-037-0000 16-13-313-005-0000 16-13-313-005-0000 16-15-220-018-0000 17-17-328-050-0000 17-18-312-067-0000 17-18-311-008-0000 17-19-213-012-0000 16-13-310-025-0000 16-13-310-025-0000 16-13-310-025-0000 16-13-310-025-0000 16-13-310-025-0000 | 149 N LOTUS AVE 166 N LA CROSSE AVE 4604 W HURON ST 4502 W WASHINGTON BLVD 46545 W LAKE ST 4604 W LAKE ST 4604 W LAKE ST 4604 W JACKSON BLVD 3009 W POLK ST 4012 W CARROLL AVE 4012 W MONROE ST 4311 W GLADYS AVE 1251 W ADAMS ST 1411 W FILLMORE ST 1216 W POLK ST 3103 W MONROE ST 1827 W HASTINGS ST 1827 W HASTINGS ST 1824 W WONSPELT RD 225 WHIPPLE ST | Owned by City | RS-3 RT-4 M1-1 RT-4 PMD 9 M1-2 PD 30 RT-4 RT-4 RT-4 RT-4 PD 30 RT-4 PD 30 RT-4 PD 30 RT-4 | 28 AUSTIN 28 AUSTIN 28 AUSTIN 28 WEST GARFIELD PARK 28 AUSTIN 28 WEST GARFIELD PARK 28 AUSTIN 28 WEST GARFIELD PARK 28 EAST GARFIELD PARK 28 WEST GARFIELD PARK 28 WEST GARFIELD PARK 28 WEST GARFIELD PARK 28 WEST GARFIELD PARK 28 MEST GARFIELD PARK 28 NEAR WEST SIDE 28 NEAR WEST SIDE 28 NEAR WEST SIDE 28 EAST GARFIELD PARK 28 EAST GARFIELD PARK 28 EAST GARFIELD PARK 28 EAST GARFIELD PARK 28 NEAR WEST SIDE | Unverified Unverified Unverified Unverified Verified Unverified Verified Verified Verified Verified Verified Verified Verified Verified Unverified Unverified Unverified Unverified Unverified Unverified Unverified Unverified Unverified Verified Verified Verified Verified Verified Verified | 4/23/1968 - 8/16/1999 - 2/26/1991 - 10/30/1980 - 7/10/1980 - 8/20/1975 |
| 16-09-316-006-0000 16-09-418-017-0000 16-10-9418-017-0000 16-10-326-040-0000 16-10-326-040-0000 16-10-309-001-0000 16-10-315-005-0000 17-19-213-037-0000 16-13-313-005-0000 16-13-313-005-0000 16-13-313-005-0000 16-15-220-018-0000 17-17-113-051-0000 17-17-138-050-0000 17-18-312-067-0000 16-13-311-008-0000 16-13-311-008-0000 16-13-311-008-0000 16-13-310-0000 16-13-101-026-0000 16-13-101-026-0000 16-13-101-026-0000 16-13-101-026-0000 | 149 N LOTUS AVE 166 N LA CROSSE AVE 4604 W HURON ST 4502 W WASHINGTON BLVD 46458 W LAKE ST 4648 W MAYPOLE AVE 1816 W 14TH ST 4040 W LAKE ST 4052 W CARROLL AVE 4012 W MONROE ST 4311 W GLADYS AVE 1251 W ADAMS ST 1411 W FILLMORE ST 2126 W POLK ST 2841 W LEXINGTON ST 3103 W MONROE ST 1827 W HASTINGS ST 2844 W W COSSEVELT RD 22 S WHIPPLE ST 3007 W MADISON ST | Owned by City | RS-3 RT-4 M1-1 RT-4 PMD 9 PMD 9 PM1-2 PD 30 RT-4 RS-3 RT-4 M1-3 RT-4 M1-3 RT-4 RM-5 PD 30 RT-4 RM-5 RT-4 RM-5 RT-4 RM-5 RT-4 RM-5 RT-4 RM-5 RT-4 RM-5 RT-4 RM-1 RT-4 RM-1 RT-4 RM-1 RT-4 RM-1 RT-4 RM-1 RT-4 RM-1 RT-4 RM-1 RT-4 RM-1 RT-4 RM-1 RT-4 RM-1 RT-4 RM-1 RT-4 RM-1 RT-4 RM-1 RT-4 RT-4 RT-4 RT-4 RT-4 RT-4 RT-4 RT-4 | 28 AUSTIN 28 AUSTIN 28 AUSTIN 28 WEST GARFIELD PARK 28 AUSTIN 28 WEST GARFIELD PARK 28 AUSTIN 28 WEST GARFIELD PARK 28 AUSTIN 28 NEAR WEST SIDE 28 WEST GARFIELD PARK 28 EAST GARFIELD PARK 28 WEST GARFIELD PARK 28 WEST GARFIELD PARK 28 WEST GARFIELD PARK 28 NEAR WEST SIDE 28 NEAR WEST SIDE 28 NEAR WEST SIDE 28 EAST GARFIELD PARK 28 EAST GARFIELD PARK 28 EAST GARFIELD PARK 28 NEAR WEST SIDE 28 NORTH LAWNDALE 28 EAST GARFIELD PARK | Unverified Unverified Unverified Unverified Verified Unverified Verified Verified Verified Verified Verified Verified Verified Verified Unverified Unverified Unverified Unverified Unverified Unverified Verified Verified Unverified Verified Unverified Unverified | 4/23/1968 - 8/16/1999 - 2/26/1991 - 10/30/1980 - 7/10/1980 - 8/20/1975 |
| 16-09-316-006-0000 16-09-418-017-0000 16-10-103-040-0000 16-10-326-040-0000 16-10-309-001-0000 16-10-315-005-0000 16-10-315-005-0000 16-13-313-005-0000 16-13-313-005-0000 16-15-203-033-0000 16-15-203-033-0000 16-15-200-0000 17-18-312-067-0000 17-18-312-067-0000 16-13-3107-0000 17-19-213-012-0000 16-13-101-0000 17-19-213-012-0000 16-13-101-0000 16-13-101-0000 16-13-101-00000 16-13-101-00000 16-13-101-0000000 16-13-101-005-00000 16-13-101-005-00000 16-13-101-005-00000 | 149 N LOTUS AVE 166 N LA CROSSE AVE 4604 W HURON ST 4502 W WASHINGTON BLVD 4645 W LAKE ST 4648 W MAYPOLE AVE 1816 W 14TH ST 4004 W JACKSON BLVD 3049 W POLK ST 4052 W CARROLL AVE 4012 W MONROE ST 4311 W GLADYS AVE 1251 W ADAMS ST 1411 W FILLMORE ST 1216 W POLK ST 1216 W POLK ST 13103 W MONROE ST 13103 W MONROE ST 1327 W HASTINGS ST 2844 W LEXINGTON ST 3103 W MONROE ST 2844 W ROOSEVELT RD 22 S WHIPPLE ST 3007 W MADISON ST 2843 W HADSINGS NT 2843 W FLOURINGY ST | Owned by City | RS-3 RT-4 M1-1 RT-4 PMD 9 M1-2 PD 30 RT-4 RT-4 RT-4 RT-4 RT-4 PD 30 RT-4 RM-5 PD 30 RT-4 RM-5 RT-4 RM-5 RT-4 RM-5 RT-4 RT-4 RM-5 RT-4 RT-4 RM-5 RT-4 RT-4 RT-4 RT-4 RT-4 RT-4 RT-4 RT-4 | 28 AUSTIN 28 AUSTIN 28 AUSTIN 28 AUSTIN 28 WEST GARFIELD PARK 28 AUSTIN 28 WEST GARFIELD PARK 28 AUSTIN 28 NEAR WEST SIDE 28 WEST GARFIELD PARK 28 EAST GARFIELD PARK 28 WEST GARFIELD PARK 28 WEST GARFIELD PARK 28 WEST GARFIELD PARK 28 NEAR WEST SIDE 28 NEAR WEST SIDE 28 NEAR WEST SIDE 28 NEAR WEST SIDE 28 EAST GARFIELD PARK 28 EAST GARFIELD PARK 28 NEAR WEST SIDE 28 NORTH LAWNDOALE 28 EAST GARFIELD PARK | Unverified Unverified Unverified Unverified Unverified Verified Unverified Verified Verified Verified Verified Verified Verified Unverified | 4/23/1968 - 8/16/1999 - 2/26/1991 - 10/30/1980 - 7/10/1980 - 8/20/1975 |
| 16-09-316-006-0000 16-09-418-017-0000 16-10-103-040-0000 16-10-326-040-0000 16-10-326-040-0000 16-10-319-010-0000 16-10-315-005-0000 17-19-213-037-0000 16-13-313-005-0000 16-13-313-005-0000 16-15-220-018-0000 17-17-13-051-0000 17-17-13-051-0000 17-18-312-067-0000 16-13-311-008-0000 17-19-213-012-0000 16-13-310-026-0000 16-13-310-026-0000 16-13-310-026-0000 16-13-307-007-0000 16-13-307-007-0000 16-13-307-007-0000 16-13-307-007-0000 | 149 N LOTUS AVE 166 N LA CROSSE AVE 4604 W HURON ST 4502 W WASHINGTON BLVD 4658 W LAKE ST 4409 W LAKE ST 4409 W LAKE ST 4409 W JAKE ST 4010 W JACKSON BLVD 3049 W POLK ST 4052 W CARROLL AVE 4012 W MONROE ST 4311 W GLADYS AVE 1251 W ADAMS ST 1411 W FILLMORE ST 1215 W POLK ST 13133 W MONROE ST 1827 W HASTINGS ST 2844 W LEXINGTON ST 3103 W MONROE ST 1827 W HASTINGS ST 2844 W ROOSEVELT RD 22 S WHIPPLE ST 3007 W MADISON ST 2843 W FLOURNOY ST 3426 W MONROE ST | Owned by City | RS-3 RT-4 M1-1 RT-4 PMD 9 M1-2 PD 30 RT-4 RT-4 RT-4 RT-4 PD 30 RT-4 PD 30 RT-4 PD 30 RT-4 PD 30 RT-4 RM-5 PD 30 RT-4 RM-5 RT-4 RM-5 RT-4 RM-5 RT-4 RM-5 RT-4 RM-5 RT-4 RM-5 RT-4 RM-5 RT-4 RM-5 RT-4 RM-5 RT-4 RM-5 RT-4 RM-5 RT-4 RM-5 RT-4 RM-5 RT-4 RM-5 RT-4 RM-5 RT-4 RM-5 RT-4 RM-5 RT-4 RM-5 RT-4 RM-5 RT-4 RM-5 RT-4 RM-5 RT-4 RM-5 RT-4 RM-5 RT-4 RM-5 RT-4 RM-5 RT-4 RM-5 RT-4 RM-5 RT-4 RM-5 RT-4 RM-5 RT-4 RM-5 RT-4 RM-5 RT-4 RM-5 RT-4 RM-5 RT-4 RM-5 RT-4 RM-5 RT-4 RM-5 RT-4 RM-5 RT-4 RM-5 RT-4 RM-5 RT-4 RM-5 RT-4 RM-5 RT-4 RM-5 RT-4 RM-5 RT-4 RM-5 RT-4 RM-5 RT-4 RM-5 RT-4 RM-5 RT-4 RM-5 RT-4 RM-5 RT-4 RM-5 RT-4 RM-5 RT-4 RM-5 RT-4 RM-5 RT-4 RM-5 RT-4 RM-5 RT-4 RT-4 RT-4 RT-4 RT-4 RT-4 RT-4 RT-4 | 28 AUSTIN 28 AUSTIN 28 AUSTIN 28 WEST GARFIELD PARK 28 AUSTIN 28 WEST GARFIELD PARK 28 AUSTIN 28 WEST GARFIELD PARK 28 AUSTIN 28 NEAR WEST SIDE 28 WEST GARFIELD PARK 28 WEST GARFIELD PARK 28 WEST GARFIELD PARK 28 WEST GARFIELD PARK 28 NEAR WEST SIDE 28 NEAR WEST SIDE 28 NEAR WEST SIDE 28 EAST GARFIELD PARK 28 EAST GARFIELD PARK 28 NEAR WEST SIDE 28 NEAR WEST SIDE 28 SEAST GARFIELD PARK 28 AUST GARFIELD PARK 28 EAST GARFIELD PARK | Unverified Unverified Unverified Unverified Verified Unverified Verified Verified Verified Verified Verified Verified Verified Verified Unverified Unverified Unverified Unverified Unverified Unverified Unverified Unverified Unverified Verified Verified Verified Verified Unverified Unverified Unverified Unverified Unverified Unverified Unverified Unverified Unverified | 4/23/1968 - 8/16/1999 - 2/26/1991 - 10/30/1980 - 7/10/1980 - 8/20/1975 |
| 16-09-316-006-0000 16-09-418-017-0000 16-10-303-040-0000 16-10-326-040-0000 16-10-399-001-0000 16-10-315-005-0000 17-19-213-037-0000 16-13-313-005-0000 16-13-313-005-0000 16-13-313-005-0000 16-15-220-018-0000 17-17-113-051-0000 17-17-138-050-0000 17-18-312-067-0000 16-13-311-008-0000 16-13-311-008-0000 16-13-311-008-0000 16-13-311-008-0000 16-13-311-008-0000 16-13-311-008-0000 16-13-311-008-0000 16-13-311-008-0000 16-13-311-008-0000 16-13-311-008-0000 16-13-101-008-0000 16-13-101-008-0000 16-13-101-008-0000 16-13-101-008-0000 16-13-101-008-0000 16-13-101-01-00000 16-13-101-01-00000 16-13-101-01-00000 16-13-101-01-00000 16-13-101-01-00000 | 149 N LOTUS AVE 166 N LA CROSSE AVE 4604 W HURON ST 4502 W WASHINGTON BLVD 46458 W LAKE ST 4409 W LAKE ST 4409 W LAKE ST 4648 W MAYPOLE AVE 1816 W 14TH ST 4040 W JACKSON BLVD 3049 W POLK ST 4052 W CARROLL AVE 4012 W MONROE ST 4311 W GLADYS AVE 1251 W ADAMS ST 1411 W FILLIMORE ST 2126 W POLK ST 2841 W LEXINGTON ST 3103 W MONROE ST 1827 W HASTINGS ST 2844 W ROOSEVELT RD 22 S WHIPPLE ST 3007 W MADISON ST 2843 W FLOURNOY ST 3426 W MONROE ST 3430 W MONROE ST | Owned by City | RS-3 RT-4 M1-1 RT-4 PMD 9 M1-2 PD 30 RT-4 RS-3 RT-4 RT-4 PD 30 RT-4 PD 30 RT-4 PD 30 RT-4 RM-5 PD 30 RT-4 RM-5 RM-5 RM-5 RM-5 RM-5 RM-5 RM-5 RM-5 | 28 AUSTIN 28 AUSTIN 28 AUSTIN 28 WEST GARFIELD PARK 28 AUSTIN 28 WEST GARFIELD PARK 28 AUSTIN 28 WEST GARFIELD PARK 28 AUSTIN 28 NEAR WEST SIDE 28 WEST GARFIELD PARK 28 EAST GARFIELD PARK 28 WEST GARFIELD PARK 28 WEST GARFIELD PARK 28 WEST GARFIELD PARK 28 NEAR WEST SIDE 28 NEAR WEST SIDE 28 NEAR WEST SIDE 28 EAST GARFIELD PARK 28 AUST GARFIELD PARK 28 AUST GARFIELD PARK 28 EAST GARFIELD PARK 28 WEST GARFIELD PARK | Unverified Unverified Unverified Unverified Unverified Verified Unverified Verified Verified Verified Verified Verified Verified Verified Unverified Unverified Unverified Unverified Unverified Unverified Unverified Unverified Verified Verified Verified Verified Unverified Unverified Unverified Unverified Unverified Unverified Unverified Unverified | 4/23/1968 - 8/16/1999 - 2/26/1991 - 10/30/1980 - 7/10/1980 - 8/20/1975 |
| 16-09-316-006-0000 16-09-418-017-0000 16-10-103-040-0000 16-10-326-040-0000 16-10-326-040-0000 16-10-399-001-0000 16-10-315-005-0000 17-19-213-037-0000 16-13-313-005-0000 16-13-313-005-0000 16-13-313-005-0000 16-15-220-018-0000 17-17-113-051-0000 17-17-138-050-0000 17-18-312-067-0000 16-13-301-0000 16-13-301-0000 16-13-301-0000 16-13-301-0000 16-13-301-0000 16-13-102-0000 16-13-102-0000 16-13-102-0000 16-13-102-0000 16-13-102-0000 16-13-102-0000 16-13-102-0000 16-13-102-0000 16-13-102-0000 16-13-102-00000 16-13-102-00000 16-13-102-00000 16-13-102-00000 16-13-307-007-00000 16-13-202-014-0000 16-13-202-014-0000 16-13-202-014-0000 16-13-202-014-0000 16-13-302-040-0000 | 149 N LOTUS AVE 166 N LA CROSSE AVE 4604 W HURON ST 4502 W WASHINGTON BLVD 46458 W LAKE ST 4409 W LAKE ST 4409 W LAKE ST 4409 W LAKE ST 4648 W MAYPOLE AVE 1816 W 14TH ST 4040 W JACKSON BLVD 3049 W POLK ST 4052 W CARROLL AVE 4012 W MONNOE ST 4311 W GLADYS AVE 1251 W ADAMS ST 1411 W FILLIMORE ST 2126 W POLK ST 2841 W LEXINGTON ST 3103 W MONNOE ST 1827 W HASTINGS ST 2844 W ROOSEVELT RD 22 S WHIPPLE ST 3007 W MADISON ST 2843 W FLOURNOY ST 3426 W MONNOE ST 34309 W MADISON ST 4316 W VAN BUREN ST 34309 W MADISON ST 4116 W VAN BUREN ST 3356 W ADAMS ST 606 S FRANCISCO AVE | Owned by City | RS-3 RT-4 M1-1 RT-4 PMD 9 M1-2 PD 30 RT-4 RT-4 RT-4 RT-4 PD 30 RT-4 PD 30 RT-4 RM-5 PD 30 RT-4 RM-5 PD 30 RT-4 RM-5 PD 30 RT-4 RM-5 PD 30 RT-4 RM-5 RM-6 RM-6 RM-6 RM-6 RM-6 RM-6 RM-6 RM-6 | 28 AUSTIN 28 AUSTIN 28 AUSTIN 28 WEST GARFIELD PARK 28 AUSTIN 28 WEST GARFIELD PARK 28 AUSTIN 28 WEST GARFIELD PARK 28 AUSTIN 28 NEAR WEST SIDE 28 WEST GARFIELD PARK 28 EAST GARFIELD PARK 28 WEST GARFIELD PARK 28 WEST GARFIELD PARK 28 WEST GARFIELD PARK 28 NEAR WEST SIDE 28 NEAR WEST SIDE 28 NEAR WEST SIDE 28 EAST GARFIELD PARK 28 AUST GARFIELD PARK 28 AUST GARFIELD PARK 28 EAST GARFIELD PARK 28 WEST GARFIELD PARK 28 EAST GARFIELD PARK | Unverified Unverified Unverified Unverified Unverified Unverified Unverified Unverified Verified Verified Verified Verified Verified Verified Unverified Unverified Unverified Unverified Unverified Unverified Unverified Unverified Verified Verified Verified Unverified | 4/23/1968 - 8/16/1999 - 2/26/1991 - 10/30/1980 - 7/10/1980 - 8/20/1975 |
| 16-09-316-006-0000 16-09-418-017-0000 16-10-103-040-0000 16-10-326-040-0000 16-10-326-040-0000 16-10-310-0000 16-10-311-008-0000 17-19-213-037-0000 16-13-313-005-0000 16-13-313-005-0000 16-15-220-018-0000 17-17-113-051-0000 17-17-13-051-0000 17-18-312-067-0000 16-13-311-008-0000 17-19-213-012-0000 16-13-311-008-0000 16-13-311-008-0000 16-13-101-026-0000 16-13-101-026-0000 16-13-101-026-0000 16-13-101-026-0000 16-13-101-026-0000 16-13-101-026-0000 16-13-101-026-0000 16-13-101-026-0000 16-13-101-026-0000 16-13-101-026-0000 16-13-101-026-0000 16-13-101-026-0000 16-13-101-026-0000 16-13-101-026-0000 16-13-200-014-0000 16-13-200-014-0000 16-15-200-014-0000 16-15-200-014-0000 16-15-200-014-0000 16-16-206-033-0000 | 149 N LOTUS AVE 166 N LA CROSSE AVE 4604 W HURON ST 4502 W WASHINGTON BLVD 4658 W LAKE ST 4409 W LAKE ST 4409 W LAKE ST 4409 W LAKE ST 4040 W JACKSON BLVD 3049 W POLK ST 4052 W CARROLL AVE 4012 W MONROE ST 4311 W GLADYS AVE 1251 W ADAMS ST 1411 W FILLMORE ST 2126 W POLK ST 2841 W LEXINGTON ST 3103 W MONROE ST 1827 W HASTINGS ST 2844 W ROOSEVELT RD 22 S WHIPPLE ST 3007 W MADISON ST 24326 W MONROE ST 4309 W MADISON ST 4326 W MONROE ST 4329 W MADISON ST 4326 W MONROE ST 4330 W MONROE ST 4330 W MONROE ST 4310 W MONROE ST 4310 W MONROE ST 4329 W MONROE ST 4330 W MONROE ST 4330 W MONROE ST 4330 W MONROE ST 4300 W MADISON ST 4316 W VAN BUREN ST 3356 W ADAMS ST | Owned by City | RS-3 RT-4 M1-1 RT-4 PMD 9 M1-2 PD 30 RT-4 RT-4 RT-4 PD 30 RT-4 PD 30 RT-4 PD 30 RT-4 PD 30 RT-4 RM-5 PD 30 RT-4 RM-5 RT-4 RM-5 RT-4 RM-5 RT-4 RM-5 RT-4 RM-5 RT-4 RM-5 RT-4 RM-5 RT-4 RM-5 RT-4 RM-5 RT-4 RM-5 RT-4 RM-5 RT-4 RM-5 RT-4 RM-5 RT-4 RM-5 RT-4 RM-5 RT-4 RM-5 RT-4 RM-5 RT-4 RM-5 RT-4 RM-5 RT-4 RM-5 RT-4 RM-5 RT-4 RM-5 RT-4 RM-5 RT-4 RM-5 RT-4 RM-5 RT-4 RM-5 RT-4 RM-5 RT-4 RM-5 RT-4 RM-5 RT-4 RM-5 RT-4 RM-5 RT-4 RM-5 RT-4 RM-5 RT-4 RM-5 RT-4 RM-5 RT-4 RM-5 RT-4 RM-5 RT-4 RM-5 RT-4 RM-5 RT-4 RM-5 RT-4 RM-5 RT-4 RM-5 RT-4 RM-5 RT-4 RM-5 RT-4 RM-5 RT-4 RM-5 RT-4 RM-5 RT-4 RM-5 RT-4 RM-5 RT-4 RM-5 RT-4 RM-5 RT-4 RM-5 RT-4 RM-5 RT-4 RM-5 RT-4 RM-5 RT-4 RM-5 RT-4 RM-5 RT-4 RM-5 RT-4 RM-5 RT-4 RM-5 RT-4 RM-5 RT-4 RM-5 RT-4 RM-5 RT-4 RM-5 RT-4 RM-5 RT-4 RM-5 RT-4 RM-5 RT-4 RM-5 RT-4 RM-5 RT-4 RT-4 RT-4 RT-4 RT-4 RT-4 RT-4 RT-4 | 28 AUSTIN 28 AUSTIN 28 AUSTIN 28 WEST GARFIELD PARK 28 AUSTIN 28 WEST GARFIELD PARK 28 AUSTIN 28 WEST GARFIELD PARK 28 AUSTIN 28 NEAR WEST SIDE 28 WEST GARFIELD PARK 28 NEAR WEST SIDE 28 NEAR WEST SIDE 28 NEAR WEST SIDE 28 EAST GARFIELD PARK 28 EAST GARFIELD PARK 28 NEAR WEST SIDE 28 SAST GARFIELD PARK 28 AUST GARFIELD PARK 28 EAST GARFIELD PARK 28 WEST GARFIELD PARK | Unverified Unverified Unverified Unverified Unverified Verified Unverified Unverified Unverified Unverified Unverified Unverified Unverified Verified Verified Verified Unverified | 4/23/1968 - 8/16/1999 - 2/26/1991 - 10/30/1980 - 7/10/1980 - 8/20/1975 |
| 16-09-316-006-0000 16-09-418-017-0000 16-10-103-040-0000 16-10-326-040-0000 16-10-326-040-0000 16-10-315-005-0000 17-19-213-037-0000 16-13-313-005-0000 16-13-313-005-0000 16-15-220-018-0000 17-17-113-051-0000 17-17-13-051-0000 17-18-312-067-0000 16-13-311-008-0000 17-19-213-012-0000 16-13-311-008-0000 16-13-311-008-0000 16-13-310-0000 16-13-307-007-0000 16-13-307-007-0000 16-13-307-007-0000 16-13-222-039-0000 16-13-222-039-0000 16-13-307-007-0000 16-13-307-007-0000 16-13-307-007-0000 16-13-307-007-0000 16-13-307-007-0000 16-13-307-007-0000 16-13-307-007-0000 16-13-307-007-0000 16-13-307-007-0000 16-13-307-007-0000 16-13-307-007-0000 16-13-307-007-0000 16-13-307-007-0000 16-13-307-007-0000 16-13-307-007-0000 16-13-307-007-0000 16-13-307-007-0000 16-13-307-007-0000 16-13-307-00000 16-13-301-00000 16-13-331-010-00000 16-13-331-010-00000 | 149 N LOTUS AVE 166 N LA CROSSE AVE 4604 W HURON ST 4502 W WASHINGTON BLVD 46458 W LAKE ST 4409 W LAKE ST 4409 W LAKE ST 4409 W JACKSON BLVD 3049 W POLK ST 4012 W CARROLL AVE 4012 W MONNOE ST 4311 W GLADYS AVE 1251 W ADAMS ST 1411 W FILLMORE ST 1216 W POLK ST 1827 W HASTINGS ST 2841 W LEXINGTON ST 3103 W MONROE ST 1827 W HASTINGS ST 2844 W ROOSEVELT RD 22 S WHIPPLE ST 3007 W MADISON ST 2843 W FLOURNOY ST 3426 W MONROE ST 4390 W MADISON ST 4316 W FLOURNOY ST 4326 W MONROE ST 4399 W MADISON ST 4356 W ADAMS ST 606 5 FRANCISCO AVE 1115 S MOZART ST 1127 S MOZART ST | Owned by City | RS-3 RT-4 M1-1 RT-4 PMD 9 M1-2 PD 30 RT-4 RT-4 RT-4 PD 30 RT-4 PD 30 RT-4 PD 30 RT-4 PD 30 RT-4 RM-5 PD 30 RT-4 RM-5 PD 30 RT-4 RM-5 RT-4 RM-5 RT-4 RM-5 RT-4 RM-5 RT-4 RM-5 RT-4 RM-5 RT-4 RM-5 RT-4 RM-5 RT-4 RM-5 RT-4 RM-5 RT-4 RM-5 RT-4 RM-5 RT-4 RM-5 RT-4 RM-5 RT-4 RM-5 RT-4 RM-5 RT-4 RM-5 RT-4 RM-5 RT-4 RM-5 RT-4 RM-5 RT-4 RM-5 RT-4 RM-5 RT-4 RM-5 RT-4 RM-5 RT-4 RM-5 RT-4 RM-5 RT-4 RM-5 RT-4 RM-5 RT-4 RM-5 RT-4 RM-5 RT-4 RM-5 RT-4 RM-5 RT-4 RM-5 RT-4 RM-5 RT-4 RM-5 RT-4 RM-5 RT-4 RM-5 RT-4 RM-5 RT-4 RM-5 RT-4 RM-5 RT-4 RM-5 RT-4 RM-5 RT-4 RM-5 RT-4 RM-5 RT-4 RM-5 RT-4 RM-5 RT-4 RM-5 RT-4 RM-5 RT-4 RM-5 RT-4 RM-5 RT-4 RM-5 RT-4 RM-5 RT-4 RM-5 RT-4 RM-5 RT-4 RM-5 RT-4 RM-5 RT-4 RM-5 RT-4 RM-5 RT-4 RM-5 RT-4 RM-5 RT-4 RM-5 RT-4 RM-5 RT-4 RM-5 RT-4 RM-5 RT-4 RM-5 RT-4 RM-5 RT-4 RM-5 RT-4 RT-4 RT-4 RT-4 RT-5 RT-4 RT-4 RT-5 RT-4 RT-5 RT-5 RT-6 RT-6 RT-6 RT-6 RT-6 RT-6 RT-6 RT-6 | 28 AUSTIN 28 AUSTIN 28 AUSTIN 28 WEST GARFIELD PARK 28 AUSTIN 28 WEST GARFIELD PARK 28 AUSTIN 28 WEST GARFIELD PARK 28 AUSTIN 28 NEAR WEST SIDE 28 WEST GARFIELD PARK 28 WEST GARFIELD PARK 28 WEST GARFIELD PARK 28 WEST GARFIELD PARK 28 NEAR WEST SIDE 28 NEAR WEST SIDE 28 NEAR WEST SIDE 28 SAT GARFIELD PARK 28 EAST GARFIELD PARK 28 AUST GARFIELD PARK 28 AUST GARFIELD PARK 28 EAST GARFIELD PARK 2 | Unverified Unverified Unverified Unverified Unverified Verified Unverified Unverified Unverified Unverified Unverified Unverified Unverified Verified Verified Unverified | 4/23/1968 - 8/16/1999 - 2/26/1991 - 10/30/1980 - 7/10/1980 - 8/20/1975 |
| 16-09-316-006-0000 16-09-418-017-0000 16-10-103-040-0000 16-10-326-040-0000 16-10-309-001-0000 16-10-311-008-0000 16-10-315-005-0000 16-13-313-005-0000 16-13-313-005-0000 16-15-220-018-0000 16-15-220-018-0000 17-17-328-050-0000 17-17-328-050-0000 17-18-312-067-0000 16-13-107-0000 16-13-107-0000 16-13-107-0000 16-13-107-0000 16-13-107-0000 16-13-107-0000 16-13-107-0000 16-13-107-0000 16-13-107-0000 16-13-107-0000 16-13-107-0000 16-13-107-0000 16-13-107-0000 16-13-107-0000 16-13-107-0000 16-13-107-0000 16-13-107-0000 16-13-107-0000 16-13-107-0000 16-13-107-0000 16-13-107-0000 16-13-107-0000 16-13-107-0000 16-13-107-0000 16-13-107-0000 16-13-107-0000 16-13-107-0000 16-13-107-0000 16-13-107-0000 16-13-107-0000 16-13-107-0000 16-13-331-005-0000 | 149 N LOTUS AVE 166 N LA CROSSE AVE 4604 W HURON ST 4502 W WASHINGTON BLVD 4645 W LAKE ST 4648 W LAKE ST 4648 W MAYPOLE AVE 1816 W 14TH ST 4000 W JACKSON BLVD 3049 W POLK ST 4052 W CARROLL AVE 4012 W MONROE ST 4311 W GLADYS AVE 1251 W ADAMS ST 1411 W FILLMORE ST 1216 W POLK ST 13103 W MONROE ST 1827 W HASTINGS ST 2844 W LEXINGTON ST 3007 W MADISON ST 3426 W MONROE ST 34309 W MADISON ST 4116 W VAN BUREN ST 3356 W ADAMS ST 606 S FRANCISCO AVE 1115 S MOZART ST | Owned by City | RS-3 RT-4 M1-1 RT-4 PMD 9 M1-2 PD 30 RT-4 RT-4 RT-4 RT-4 RT-3 RT-4 RT-4 RT-3 RT-4 RM-5 RT-4 RT-4 RT-4 RT-4 RT-4 RT-4 RT-4 RT-4 | 28 AUSTIN 28 AUSTIN 28 AUSTIN 28 WEST GARFIELD PARK 28 AUSTIN 28 WEST GARFIELD PARK 28 AUSTIN 28 WEST GARFIELD PARK 28 AUSTIN 28 NEAR WEST SIDE 28 WEST GARFIELD PARK 28 EAST GARFIELD PARK 28 WEST GARFIELD PARK 28 WEST GARFIELD PARK 28 WEST GARFIELD PARK 28 NEAR WEST SIDE 28 EAST GARFIELD PARK 28 WEST GARFIELD PARK 28 MEST GARFIELD PARK 28 MEST GARFIELD PARK 28 MEST GARFIELD PARK 28 MEST GARFIELD PARK 28 NORTH LAWNDALE 28 NORTH LAWNDALE 28 NORTH LAWNDALE 28 EAST GARFIELD PARK | Unverified Unverified Unverified Unverified Unverified Unverified Unverified Unverified Verified Verified Verified Verified Verified Verified Unverified | 4/23/1968 - 8/16/1999 - 2/26/1991 - 10/30/1980 - 7/10/1980 - 8/20/1975 |
| 16-09-316-006-0000 16-09-418-017-0000 16-10-103-040-0000 16-10-326-040-0000 16-10-309-001-00000 16-10-315-005-00000 17-19-213-037-00000 16-13-313-005-0000 16-13-313-005-0000 16-15-220-018-0000 17-17-213-037-00000 16-15-220-018-0000 17-17-328-050-0000 17-18-312-067-00000 16-13-101-00000 17-19-213-012-00000 16-13-101-005-00000 16-13-101-005-00000 16-13-101-005-00000 16-13-101-005-00000 16-13-101-005-00000 16-13-101-005-00000 16-13-101-005-00000 16-13-101-005-00000 16-13-101-005-00000 16-13-101-005-00000 16-13-101-005-00000 16-13-101-005-00000 16-13-101-005-00000 16-13-101-005-00000 16-13-101-005-00000 16-13-101-005-00000 16-13-101-005-00000 16-13-101-005-00000 16-13-101-005-00000 16-13-101-005-00000 16-13-101-005-00000 16-13-101-005-00000 16-13-101-005-00000 16-13-101-000000 16-13-101-000000 16-13-101-000000 16-13-311-010-00000 16-13-311-010-00000 16-13-311-010-00000 16-13-101-00000000 16-13-101-000000000000000000000000000000 | 149 N LOTUS AVE 166 N LA CROSSE AVE 4604 W HURON ST 4502 W WASHINGTON BLVD 4645 W LAKE ST 4648 W LAKE ST 4648 W MAYPOLE AVE 1816 W 14TH ST 4052 W CARROLL AVE 4012 W MONROE ST 4311 W GLADYS AVE 1251 W ADAMS ST 1411 W FILLMORE ST 1216 W POLK ST 13133 W MONROE ST 1827 W HASTINGS ST 2844 W LEXINGTON ST 3030 W MONROE ST 1827 W HASTINGS ST 2844 W ROOSEVELT RD 22 S WHIPPLE ST 3007 W MADISON ST 3426 W MONROE ST 4319 W MADISON ST 4310 W MADISON ST 4310 W MADISON ST 4310 W MADISON ST 43116 W JAN BUREN ST 3356 W ADAMS ST 1127 S MOZART ST | Owned by City | RS-3 RT-4 M1-1 RT-4 PMD 9 M1-2 PD 30 RT-4 RT-4 RT-4 RT-4 PD 30 RT-4 PD 30 RT-4 RM-5 PD 30 RT-4 RM-5 PD 30 RT-4 RM-5 RT-4 RM-5 RT-4 RM-5 RT-4 RM-5 RT-4 RM-5 RT-4 RM-5 RT-4 RM-5 RT-4 RM-5 RT-4 RM-5 RT-4 RM-5 RT-4 RM-5 RT-4 RM-5 RT-4 RM-5 RT-4 RM-5 RT-4 RM-5 RT-4 RM-5 RT-4 RM-5 RT-4 RT-4 RM-5 RT-4 RT-4 RM-5 RT-4 RT-4 RM-5 RT-4 RT-4 RM-5 RT-4 RT-4 RM-5 RT-4 RT-4 RT-4 RT-4 RT-4 RT-4 RM-5 RT-4 RT-4 RT-4 RT-4 RT-4 RT-4 RT-4 RT-4 | 28 AUSTIN 28 AUSTIN 28 AUSTIN 28 AUSTIN 28 WEST GARFIELD PARK 28 AUSTIN 28 WEST GARFIELD PARK 28 AUSTIN 28 NEST GARFIELD PARK 28 EAST GARFIELD PARK 28 WEST GARFIELD PARK 28 MEST GARFIELD PARK 28 NEAR WEST SIDE 28 NEAR WEST GARFIELD PARK 28 EAST GARFIELD PARK 28 WEST GARFIELD PARK 28 NORTH LAWNDALE 28 NORTH LAWNDALE 28 NORTH LAWNDALE 28 NORTH LAWNDALE 28 EAST GARFIELD PARK | Unverified Unverified Unverified Unverified Unverified Verified Unverified | 4/23/1968 - 8/16/1999 - 2/26/1991 - 10/30/1980 - 7/10/1980 - 8/20/1975 |
| 16-09-316-006-0000 16-09-418-017-0000 16-10-103-040-0000 16-10-326-040-0000 16-10-326-040-0000 16-10-315-005-0000 17-19-213-037-0000 16-13-313-005-0000 16-13-313-005-0000 16-15-220-018-0000 17-17-113-051-0000 17-17-113-051-0000 17-17-1328-050-0000 17-18-312-067-0000 16-13-311-008-0000 17-19-213-012-0000 16-13-311-008-0000 16-13-310-0000 16-13-307-007-0000 16-13-307-007-0000 16-13-307-007-0000 16-13-307-007-0000 16-13-307-007-0000 16-13-307-007-0000 16-13-307-007-0000 16-13-307-007-0000 16-13-307-007-0000 16-13-307-007-0000 16-13-307-007-0000 16-13-307-007-0000 16-13-307-007-0000 16-13-307-007-0000 16-13-307-007-0000 16-13-307-007-0000 16-13-307-007-0000 16-13-307-007-0000 16-13-307-007-0000 16-13-307-007-0000 16-13-307-007-0000 16-13-307-00000 16-13-301-00000 16-13-31-101-00000 16-13-101-101-00000 16-13-11-101-00000 16-13-11-11-11-101-00000 | 149 N LOTUS AVE 166 N LA CROSSE AVE 4604 W HURON ST 4502 W WASHINGTON BLVD 46458 W LAKE ST 4409 W LAKE ST 4409 W LAKE ST 4409 W JAKE ST 4409 W JACKSON BLVD 3049 W POLK ST 4012 W MONNOE ST 4311 W GLADYS AVE 1251 W ADAMS ST 1411 W FILLMORE ST 1216 W POLK ST 18281 W LEXINGTON ST 1303 W MONROE ST 1827 W HASTINGS ST 2844 W LEXINGTON ST 1303 W MONROE ST 1827 W HASTINGS ST 2844 W ROOSEVELT RD 22 S WHIPPLE ST 3007 W MADISON ST 2843 W FLOURNOY ST 4326 W MONROE ST 4399 W MADISON ST 4305 W FLOURNOY ST 4306 S FRANCISCO AVE 1115 S MOZART ST 1117 S MOZART ST 1212 S W FLOURNOY ST 1112 S MOZART ST 1219 W FLOURNOY ST 1112 S MOZART ST 1219 W FLOURNOY ST 1219 W FLOURNOY ST 1219 W FLOURNOY ST 1115 S MOZART ST 1219 W FLOURNOY ST 1112 S MOZART ST 1219 W FLOURNOY ST 1121 W FLOURNOY ST 1131 W FLOURNOY ST 1131 W FLOURNOY ST 1131 W FLOURNOY ST | Owned by City | RS-3 RT-4 M1-1 RT-4 PMD 9 M1-2 PD 30 RT-4 RT-4 RT-4 PD 30 RT-4 PD 30 RT-4 PD 30 RT-4 PD 30 RT-4 RM-5 PD 30 RT-4 RM-5 PD 30 RT-4 RM-5 PD 30 RT-4 RM-5 RT-4 RM-5 RT-4 RM-5 RT-4 RM-5 RT-4 RM-5 RT-4 RM-5 RT-4 RM-5 RT-4 RM-5 RT-4 RM-5 RT-4 RM-5 RT-4 RM-5 RT-4 RM-5 RT-4 RM-5 RT-4 RM-5 RT-4 RM-5 RT-4 RM-5 RT-4 RM-5 RT-4 RM-5 RT-4 RM-5 RT-4 RM-5 RT-4 RM-5 RT-4 RM-5 RT-4 RM-5 RT-4 RM-5 RT-4 RM-5 RT-4 RM-5 RT-4 RM-5 RT-4 RM-5 RT-4 RM-5 RT-4 RM-5 RT-4 RM-5 RT-4 RM-5 RT-4 RM-5 RT-4 RM-5 RT-4 RM-5 RT-4 RM-5 RT-4 RM-5 RT-4 RM-5 RT-4 RM-5 RT-4 RM-5 RT-4 RM-5 RT-4 RM-5 RT-4 RM-5 RT-4 RM-5 RT-4 RM-5 RT-4 RM-5 RT-4 RM-5 RT-4 RM-5 RT-4 RM-5 RT-4 RM-5 RT-4 RM-5 RT-4 RM-5 RT-4 RM-5 RT-4 RM-5 RT-4 RM-5 RT-4 RM-5 RT-4 RM-5 RT-4 RM-5 RT-4 RT-4 RT-5 RT-4 RT-5 RT-4 RT-5 RT-4 RT-5 RT-4 RT-5 RT-6 RT-6 RT-6 RT-6 RT-6 RT-6 RT-6 RT-6 | 28 AUSTIN 28 AUSTIN 28 AUSTIN 28 WEST GARFIELD PARK 28 AUSTIN 28 WEST GARFIELD PARK 28 AUSTIN 28 WEST GARFIELD PARK 28 AUSTIN 28 NEAR WEST SIDE 28 WEST GARFIELD PARK 28 NEAR WEST SIDE 28 NEAR WEST SIDE 28 NEAR WEST SIDE 28 SAST GARFIELD PARK 28 EAST GARFIELD PARK 28 AUST GARFIELD PARK 28 AUST GARFIELD PARK 28 EAST GARFIELD PARK 28 WEST GARFIELD PARK 28 WEST GARFIELD PARK 28 WEST GARFIELD PARK 28 WEST GARFIELD PARK 28 EAST GARFIELD PARK 28 NORTH LAWNDALE 28 EAST GARFIELD PARK 28 WEST GARFIELD PARK 28 WEST GARFIELD PARK 28 MEST GARFIELD PARK 28 M | Unverified Unverified Unverified Unverified Unverified Unverified Unverified Verified Verified Verified Verified Verified Verified Verified Verified Unverified | 4/23/1968 - 8/16/1999 - 2/26/1991 - 10/30/1980 - 7/10/1980 - 8/20/1975 |
| 16-09-316-006-0000 16-09-418-017-0000 16-10-103-040-0000 16-10-326-040-0000 16-10-309-001-00000 16-10-315-005-0000 16-10-315-005-0000 16-13-313-005-0000 16-13-313-005-0000 16-15-203-013-0000 16-15-203-013-0000 16-15-203-013-0000 17-17-113-05-0000 17-17-13-05-0000 17-17-13-105-0000 17-17-13-105-0000 17-18-312-067-0000 16-13-310-0000 16-13-310-0000 16-13-307-0000 16-13-30000 16-13-30000 16-13-30000 16-13-30000 16-13-30000 16-13-30000 16-13-300000 16-13-30000 16-13-30000 16-13-30000 16-13-30000 16-13-30000 16-13-301-00000 16-13-31-00000 16-13-31-00000 16-13-31-00000 16-13-31-00000 16-13-31-00000 16-13-31-00000 16-13-31-00000 16-13-31-00000 16-13-31-00000 16-13-31-00000 16-13-31-00000 16-13-31-00000 16-13-31-00000 16-13-31-00000 16-13-31-00000 16-13-31-00000 | 149 N LOTUS AVE 166 N LA CROSSE AVE 4604 W HURON ST 4502 W WASHINGTON BLVD 4645 W LAKE ST 4648 W MAYPOLE AVE 1816 W 14TH ST 4009 W JACKSON BLVD 3049 W POLK ST 4052 W CARROLL AVE 4012 W MONROE ST 4311 W GLADYS AVE 1251 W ADAMS ST 1411 W FILLMORE ST 1216 W POLK ST 2126 W POLK ST 225 W HORNOR ST 3103 W MONROE ST 32841 W LEXINGTON ST 3103 W MONROE ST 2843 W HASTINGS ST 2844 W ROSEVELT RD 22 SWHIPPLE ST 3007 W MADAISON ST 3426 W MONROE ST 43309 W MADAISON ST 4116 W VAN BUREN ST 3356 W ADAMS ST 1117 S MOZART ST 1127 S MOZART ST 1127 S MOZART ST 1127 S MOZART ST 4123 W ADAMS ST 41303 W HORNISCO AVE 1115 S MOZART ST 1127 S MOZART ST 1127 S MOZART ST 4123 W ADAMS ST 41303 W FIFTH AVE 3855 W VAN BUREN ST | Owned by City | RS-3 RT-4 M1-1 RT-4 PMD 9 M1-2 PD 30 RT-4 RT-4 RT-4 RT-4 RT-4 RM-5 PD 30 RT-4 RM-5 PD 30 RT-4 RM-5 RT-4 RT-4 RT-4 RT-4 RT-4 RT-4 RT-4 RT-4 | 28 AUSTIN 28 AUSTIN 28 AUSTIN 28 AUSTIN 28 WEST GARFIELD PARK 28 AUSTIN 28 WEST GARFIELD PARK 28 AUSTIN 28 NEAR WEST SIDE 28 WEST GARFIELD PARK 28 EAST GARFIELD PARK 28 WEST GARFIELD PARK 28 WEST GARFIELD PARK 28 WEST GARFIELD PARK 28 WEST GARFIELD PARK 28 MEST GARFIELD PARK 28 NEAR WEST SIDE 28 NORTH LAWNDALE 28 EAST GARFIELD PARK 28 WEST GARFIELD PARK 28 WEST GARFIELD PARK 28 WEST GARFIELD PARK 28 WEST GARFIELD PARK 28 MEST GARFIELD PARK 28 MEST GARFIELD PARK 28 EAST GARFIELD PARK 28 MEST GARFIELD PARK 28 MEST GARFIELD PARK 28 NORTH LAWNDALE 28 EAST GARFIELD PARK 28 WEST GARFIELD PARK 28 WEST GARFIELD PARK 28 WEST GARFIELD PARK 28 MEST GARFIELD PARK 28 WEST GARFIELD PARK | Unverified Unverified Unverified Unverified Unverified Unverified Unverified Verified Verified Verified Verified Verified Verified Unverified | 4/23/1968 - 8/16/1999 - 2/26/1991 - 10/30/1980 - 7/10/1980 - 8/20/1975 |
| 16-09-316-006-0000 16-09-418-017-0000 16-10-103-040-0000 16-10-326-040-0000 16-10-309-001-00000 16-10-311-008-0000 16-10-315-005-0000 17-19-213-037-0000 16-13-313-005-0000 16-13-313-005-0000 16-15-220-018-0000 17-17-313-051-0000 17-17-313-051-0000 17-17-313-051-0000 17-17-313-051-0000 17-18-312-067-0000 16-13-107-031-0000 17-19-213-012-0000 16-13-101-026-0000 16-13-101-026-0000 16-13-101-026-0000 16-13-101-026-0000 16-13-331-005-0000 16-13-331-005-0000 16-13-331-005-0000 16-13-331-005-0000 16-13-331-005-0000 16-13-331-005-0000 16-13-331-005-0000 16-13-331-005-0000 16-13-331-005-0000 16-13-331-005-0000 16-13-311-005-0000 16-13-311-005-0000 16-13-311-005-0000 16-13-311-005-0000 16-13-311-005-0000 16-13-311-005-0000 16-13-311-005-0000 16-13-311-005-0000 16-13-311-005-0000 16-13-311-005-0000 16-13-311-005-0000 16-13-311-00000 16-14-113-001-00000 16-14-113-001-00000 16-14-113-001-00000 | 149 N LOTUS AVE 166 N LA CROSSE AVE 4604 W HURON ST 4502 W WASHINGTON BLVD 4645 W LAKE ST 4648 W LAKE ST 4648 W MAYPOLE AVE 1816 W 14TH ST 4050 W JACKSON BLVD 3049 W POLK ST 4051 W ADAMS ST 4011 W GLADYS AVE 1251 W ADAMS ST 1411 W FILLMORE ST 1216 W POLK ST 1225 W HOSTINGS ST 2841 W LEXINGTON ST 3103 W MONROE ST 1827 W HASTINGS ST 2844 W ROOSEVELT RD 22 S WHIPPLE ST 3007 W MADISON ST 4369 W MADISON ST 4369 W MADISON ST 4379 W FLOURNOY ST 4379 W ADAMS ST 4379 W FLOURNOY ST 4379 W ADAMS ST 3310 W WADISON ST | Owned by City | RS-3 RT-4 PMID 9 MI-2 PD 30 RT-4 RT-4 RT-4 RT-4 PD 30 RT-4 PD 30 RT-4 PD 30 RT-4 PD 30 RT-4 RM-5 PD 30 RT-4 RM-5 RT-4 RM-5 RT-4 RM-5 RT-4 RM-5 RT-4 RM-5 RT-4 RM-5 RT-4 RM-5 RT-4 RM-5 RT-4 RM-5 RT-4 RM-5 RT-4 RM-5 RT-4 RM-5 RT-4 RM-5 RT-4 RM-5 RT-4 RM-5 RT-4 RM-5 RT-4 RM-5 RT-4 RM-5 RT-4 RM-5 RT-4 RM-5 RT-4 RM-5 RT-4 RM-5 RT-4 RM-5 RT-4 RM-5 RT-4 RM-5 RT-4 RM-5 RT-4 RM-5 RT-4 RM-5 RT-4 RM-5 RT-4 RM-5 RT-4 RM-5 RT-4 RM-5 RT-4 RM-5 RT-4 RM-5 RT-4 RM-5 RT-4 RM-5 RT-4 RM-5 RT-4 RM-5 RT-4 RM-5 RT-4 RM-5 RT-4 RM-5 RT-4 RM-5 RT-4 RT-4 RT-4 RT-4 RT-4 RT-4 RT-4 RT-4 | 28 AUSTIN 28 AUSTIN 28 AUSTIN 28 AUSTIN 28 WEST GARFIELD PARK 28 AUSTIN 28 WEST GARFIELD PARK 28 AUSTIN 28 WEST GARFIELD PARK 28 EAST GARFIELD PARK 28 EAST GARFIELD PARK 28 WEST GARFIELD PARK 28 WEST GARFIELD PARK 28 WEST GARFIELD PARK 28 WEST GARFIELD PARK 28 MEST GARFIELD PARK 28 EAST GARFIELD PARK 28 WEST GARFIELD PARK 28 WEST GARFIELD PARK 28 EAST GARFIELD PARK | Unverified Unverified Unverified Unverified Unverified Verified Unverified | 4/23/1968 - 8/16/1999 - 2/26/1991 - 10/30/1980 - 7/10/1980 - 8/20/1975 |
| 16-09-316-006-0000 16-09-418-017-0000 16-10-030-400-0000 16-10-326-400-0000 16-10-326-400-0000 16-10-315-005-0000 17-19-213-037-0000 16-13-313-005-0000 16-13-313-005-0000 16-13-313-005-0000 16-15-220-018-0000 17-17-113-051-0000 17-17-113-051-0000 17-17-113-051-0000 17-18-312-067-0000 16-13-311-008-0000 16-13-311-008-0000 16-13-310-0000 16-13-310-0000 16-13-307-007-0000 16-13-307-007-0000 16-13-307-007-0000 16-13-307-007-0000 16-13-307-007-0000 16-13-307-007-0000 16-13-307-007-0000 16-13-307-007-0000 16-13-307-007-0000 16-13-301-0000 16-13-301-00000 16-13-301-00000 16-13-301-00000 16-13-301-00000 16-13-301-00000 16-13-301-00000 16-13-301-00000 16-13-301-00000 16-13-301-00000 16-13-301-00000 16-13-1000000 16-13-1000000 16-13-1000000 16-13-113-010-00000 16-13-113-010-00000 16-14-113-001-00000 16-14-113-001-00000 16-14-200-008-00000 16-14-200-008-00000 16-14-200-008-00000 | 149 N LOTUS AVE 166 N LA CROSSE AVE 4604 W HURON ST 4502 W WASHINGTON BLVD 46458 W LAKE ST 4409 W LAKE ST 4409 W LAKE ST 4409 W JAKE ST 4409 W JACKSON BLVD 3049 W POLK ST 4012 W MONNOE ST 4311 W GLADYS AVE 1251 W ADAMS ST 1411 W FILLMORE ST 1216 W POLK ST 18281 W LEXINGTON ST 3103 W MONROE ST 1827 W HASTINGS ST 2844 W LEXINGTON ST 3103 W MONROE ST 1827 W HASTINGS ST 2844 W ROOSEVELT RD 22 S WHIPPLE ST 3007 W MADISON ST 4316 W VAN BUREN ST 3356 W ADAMS ST 1127 S MOZART ST 1127 S MOZART ST 1127 S MOZART ST 1213 S W ADAMS ST 2719 W FLOURNOY ST 4116 W VAN BUREN ST 3356 W ADAMS ST 2719 W FLOURNOY ST 41123 W ADAMS ST 1127 S MOZART ST 1127 S MOZART ST 1127 S MOZART ST 1133 W MADISON ST 3353 W MADISON ST 3353 W MADISON ST | Owned by City | RS-3 RT-4 M1-1 RT-4 PMD 9 M1-2 PD 30 RT-4 RT-4 RT-4 RT-4 PD 30 RT-4 RT-4 PD 30 RT-4 PD 30 RT-4 RM-5 PD 30 C1-3 RT-4 RM-5 RT-4 RM-5 RT-4 RM-5 RT-4 RM-5 RT-4 RM-5 RT-4 RM-5 RT-4 RT-4 RT-4 RT-4 RT-4 RT-4 RT-4 RT-4 | 28 AUSTIN 28 AUSTIN 28 AUSTIN 28 WEST GARFIELD PARK 28 AUSTIN 28 WEST GARFIELD PARK 28 AUSTIN 28 WEST GARFIELD PARK 28 AUSTIN 28 NEAR WEST SIDE 28 WEST GARFIELD PARK 28 NEAR WEST SIDE 28 SAST GARFIELD PARK 28 AUST GARFIELD PARK 28 AUST GARFIELD PARK 28 EAST GARFIELD PARK 28 EAST GARFIELD PARK 28 EAST GARFIELD PARK 28 EAST GARFIELD PARK 28 WEST GARFIELD PARK 28 EAST GARFIELD PARK 28 WEST GARFIELD PARK 28 EAST GARFIELD PARK 28 WEST GARFIELD PARK 28 WEST GARFIELD PARK 28 WEST GARFIELD PARK 28 EAST GARFIELD PARK | Unverified Unverified Unverified Unverified Unverified Unverified Unverified Verified Verified Verified Verified Verified Verified Verified Verified Unverified | 4/23/1968 - 8/16/1999 - 2/26/1991 - 10/30/1980 - 7/10/1980 - 8/20/1975 |
| 16-09-316-006-0000 16-09-418-017-0000 16-10-103-040-0000 16-10-326-040-0000 16-10-309-001-00000 16-10-315-005-0000 16-10-315-005-0000 16-13-313-005-0000 16-13-313-005-0000 16-15-203-018-0000 16-15-203-018-0000 16-15-200-118-0000 17-18-312-067-0000 17-18-312-067-0000 17-18-312-067-0000 16-13-313-005-0000 17-18-312-067-0000 16-13-310-0000 16-13-310-0000 16-13-300-0000 16-13-300-0000 16-13-300-0000 16-13-300-0000 16-13-300-0000 16-13-300-0000 16-13-300-0000 16-13-300-0000 16-13-300-0000 16-13-310-0000 16-13-310-0000 16-13-310-0000 16-13-310-0000 16-13-310-0000 16-13-310-0000 16-13-310-0000 16-13-310-0000 16-13-311-010-0000 16-13-311-010-0000 16-13-113-010-0000 16-13-113-010-0000 16-13-113-010-0000 16-13-113-010-0000 16-14-113-010-0000 16-14-113-010-0000 16-14-120-000-00000 16-14-120-000-000000 16-14-120-000-0000000000000000000000000000 | 149 N LOTUS AVE 166 N LA CROSSE AVE 4604 W HURON ST 4502 W WASHINGTON BLVD 4645 W LAKE ST 4648 W MAYPOLE AVE 1816 W 14TH ST 4009 W JACKSON BLVD 3049 W POLK ST 4052 W CARROLL AVE 4012 W MONROE ST 4311 W GLADYS AVE 1251 W ADAMS ST 1411 W FILLMORE ST 1216 W POLK ST 1216 W POLK ST 13103 W MONROE ST 1827 W HASTINGS ST 2844 W LEXINGTON ST 3103 W MONROE ST 1827 W HASTINGS ST 2844 W LOURNOY ST 3426 W MONROE ST 3426 W MONROE ST 1827 W HASTINGS ST 2843 W LEXINGTON ST 3160 W MADISON ST 3466 W MONROE ST 3475 W MADISON ST 3475 W MADISON ST 3475 W MADISON ST 3475 W MADISON ST 3475 W OLD WAST 3475 W ADAMS ST 3779 W FLOURNOY ST 3779 W FLOURNOY ST 3779 W FLOURNOY ST 3779 W FLOURNOY ST 3779 W ADAMS ST | Owned by City | RS-3 RT-4 M1-1 RT-4 PMD 9 M1-2 PD 30 RT-4 RT-4 RT-4 RT-4 RT-4 PD 30 RT-4 RM-5 PD 30 RT-4 RM-5 RT-4 RT-4 RT-4 RT-4 RT-4 RT-4 RT-4 RT-4 | 28 AUSTIN 28 AUSTIN 28 AUSTIN 28 AUSTIN 28 WEST GARFIELD PARK 28 AUSTIN 28 WEST GARFIELD PARK 28 AUSTIN 28 NEST GARFIELD PARK 28 EAST GARFIELD PARK 28 EAST GARFIELD PARK 28 WEST GARFIELD PARK 28 WEST GARFIELD PARK 28 WEST GARFIELD PARK 28 WEST GARFIELD PARK 28 NEAR WEST SIDE 28 AUST GARFIELD PARK 28 EAST GARFIELD PARK 28 WEST GARFIELD PARK 28 WEST GARFIELD PARK 28 WEST GARFIELD PARK 28 MEST GARFIELD PARK 28 MEST GARFIELD PARK 28 EAST GARFIELD PARK 28 EAST GARFIELD PARK 28 MEST GARFIELD PARK 28 EAST GARFIELD PARK 28 MEST GARFIELD PARK 28 WEST | Unverified Unverified Unverified Unverified Unverified Unverified Unverified Verified Verified Verified Verified Verified Verified Unverified | 4/23/1968 - 4/23/1968 - 8/16/1999 - 2/26/1991 - 10/30/1980 - 7/10/1980 - 8/20/1975 |
| 16-09-316-006-0000 16-09-418-017-0000 16-10-103-040-0000 16-10-326-040-0000 16-10-309-001-00000 16-10-311-008-0000 16-10-315-005-00000 17-19-213-037-00000 16-13-313-005-00000 16-13-313-005-00000 16-15-220-018-00000 17-17-328-050-00000 17-17-328-050-00000 17-17-328-050-00000 17-17-328-050-00000 17-17-328-050-00000 17-18-312-067-00000 16-13-107-031-00000 16-13-107-031-00000 16-13-101-026-00000 16-13-101-026-00000 16-13-101-026-00000 16-13-101-026-00000 16-13-101-026-00000 16-13-101-026-00000 16-13-101-026-00000 16-13-101-026-00000 16-13-101-026-00000 16-13-101-000000 16-13-101-000000 16-13-101-000000000000000000000000000000 | 149 N LOTUS AVE 166 N LA CROSSE AVE 4604 W HURON ST 4502 W WASHINGTON BLVD 46458 W LAKE ST 4648 W MAYPOLE AVE 1816 W 14TH ST 4040 W JACKSON BLVD 3049 W POLK ST 4051 W CARROLL AVE 4012 W MONROE ST 4311 W GLADYS AVE 1251 W ADAMS ST 1411 W FILLMORE ST 1216 W POLK ST 1225 W HOSTINGS ST 2841 W LEXINGTON ST 3103 W MONROE ST 1827 W HASTINGS ST 2844 W ROSSEVELT RD 22 S WHIPPLE ST 3007 W MADISON ST 4326 W MONROE ST 4326 W MONROE ST 4350 W MADISON ST 4416 W ADAMS ST 606 S FRANCISCO AVE 1115 S MOZART ST 1127 S MOZART ST 1127 S MOZART ST 1127 S MOZART ST 1123 W FLOURNOY ST 4123 W ADAMS ST 3103 W FIFTH AVE 8355 W VAN BUREN ST 3353 W WADISON ST 4123 W ADAMS ST 3103 W FIFTH AVE 8355 W VAN BUREN ST 5331 W MADISON ST 15331 W MADISON ST 15350 W FLITTH AVE | Owned by City | RS-3 RT-4 PMID 9 MI-1 RT-4 PMID 9 MI-2 PD 30 RT-4 RT-4 RT-4 RT-3 RT-4 PD 30 RT-4 RT-4 PD 30 RT-4 RM-5 PD 30 CT-4 RM-5 PD 30 RT-4 RM-5 RT-4 RT-4 RT-4 RT-4 RT-4 RT-4 RT-4 RT-4 | 28 AUSTIN 28 AUSTIN 28 AUSTIN 28 AUSTIN 28 WEST GARFIELD PARK 28 AUSTIN 28 WEST GARFIELD PARK 28 AUSTIN 28 WEST GARFIELD PARK 28 EAST GARFIELD PARK 28 WEST GARFIELD PARK 28 NEAR WEST SIDE 28 NEAR WEST SIDE 28 NEAR WEST SIDE 28 NEAR WEST SIDE 28 SAT GARFIELD PARK 28 EAST GARFIELD PARK 28 WEST GARFIELD PARK 28 WEST GARFIELD PARK 28 WEST GARFIELD PARK 28 WEST GARFIELD PARK 28 EAST GARFIELD PARK 28 WEST GARFIELD PARK 28 EAST GARFIELD PARK | Unverified Unverified Unverified Unverified Unverified Verified Unverified Verified Verified | 4/23/1968 - 4/23/1968 - 8/16/1999 - 2/26/1991 - 10/30/1980 - 7/10/1980 - 8/20/1975 - - 9/2/1970 - 1/20/2000 - - - - - - - - - - - - - |
| 16-09-316-006-0000 16-09-418-017-0000 16-10-030-400-0000 16-10-326-400-0000 16-10-326-400-0000 16-10-315-005-0000 17-19-213-037-0000 16-13-313-005-0000 16-13-313-005-0000 16-13-313-005-0000 16-15-220-018-0000 17-17-113-051-0000 17-17-113-051-0000 17-17-113-051-0000 17-18-312-067-0000 16-13-311-008-0000 16-13-311-008-0000 16-13-310-0000 16-13-310-0000 16-13-307-007-0000 16-13-307-007-0000 16-13-307-007-0000 16-13-307-007-0000 16-13-307-007-0000 16-13-307-007-0000 16-13-307-007-0000 16-13-307-007-0000 16-13-307-007-0000 16-13-301-0000 16-13-301-00000 16-13-301-00000 16-13-301-00000 16-13-301-00000 16-13-301-00000 16-13-301-00000 16-13-301-00000 16-13-301-00000 16-13-301-00000 16-13-301-00000 16-13-301-00000 16-13-301-00000 16-13-1000000 16-13-1000000 16-14-100-000000000000000000000000000000 | 149 N LOTUS AVE 166 N LA CROSSE AVE 4604 W HURON ST 4502 W WASHINGTON BLVD 46458 W LAKE ST 4409 W LAKE ST 4409 W LAKE ST 4409 W JAKE ST 4648 W MAYPOLE AVE 1816 W 14TH ST 4012 W MONNOE ST 4012 W MONNOE ST 4012 W ADAMS ST 1411 W FILMORE ST 2126 W POLK ST 2841 W LEXINGTON ST 3103 W MONROE ST 1827 W HASTINGS ST 2844 W ROSSEVELT RD 22 S WHIPPLE ST 3007 W MADISON ST 2843 W FLOURNOY ST 4316 W VAN BUREN ST 3356 W ADAMS ST 1127 S MOZART ST 1128 W ADAMS ST 1303 W HADISON ST 28358 W ADAMS ST 1060 S FRANCISCO AVE 1115 S MOZART ST 1127 S MOZART ST 1127 S MOZART ST 1128 W ADAMS ST 1303 W HIFTH AVE 3855 W VAN BUREN ST 33531 W MADISON ST 1849 W HASTINGS ST 18533 W MADISON ST 1849 W HASTINGS ST 1850 SW HADISON ST 1849 W HASTINGS ST 1850 SW HADISON ST 1849 W HASTINGS ST 1850 SW HADISON ST 1849 W HASTINGS ST 1850 SW HALITON ST 13312 W LAKE ST | Owned by City | RS-3 RT-4 PMID 9 M1-1 PMD 9 M1-2 PD 30 RT-4 RT-4 RT-4 RT-4 PD 30 RT-4 PD 30 RT-4 PD 30 RT-4 PD 30 RT-4 RM-5 PD 30 C1-3 RT-4 RM-5 PD 30 C1-3 RT-4 RM-5 RT-4 RM-5 RT-4 RT-4 RT-4 RT-4 RT-4 RT-4 RT-4 RT-4 | 28 AUSTIN 28 AUSTIN 28 AUSTIN 28 WEST GARFIELD PARK 28 AUSTIN 28 WEST GARFIELD PARK 28 AUSTIN 28 WEST GARFIELD PARK 28 AUSTIN 28 NEAR WEST SIDE 28 WEST GARFIELD PARK 28 NEAR WEST SIDE 28 SAST GARFIELD PARK 28 AUST GARFIELD PARK 28 AUST GARFIELD PARK 28 EAST GARFIELD PARK 28 EAST GARFIELD PARK 28 EAST GARFIELD PARK 28 EAST GARFIELD PARK 28 WEST GARFIELD PARK 28 WEST GARFIELD PARK 28 WEST GARFIELD PARK 28 WEST GARFIELD PARK 28 EAST GARFIELD PARK 28 WEST GARFIELD PARK 28 EAST GARF | Unverified Unverified Unverified Unverified Unverified Unverified Unverified Verified Verified Verified Verified Verified Verified Verified Unverified Verified Verified | 4/23/1968 - 4/23/1968 - 8/16/1999 - 2/26/1991 - 10/30/1980 - 7/10/1980 - 8/20/1975 |
| 16-09-316-006-0000 16-09-418-017-0000 16-10-30-400-0000 16-10-326-040-0000 16-10-309-001-00000 16-10-315-005-00000 16-10-315-005-00000 16-13-313-005-0000 16-13-313-005-0000 16-15-203-018-0000 16-15-203-018-0000 16-15-200-18-0000 17-18-312-067-0000 16-13-313-005-0000 17-18-312-067-0000 16-13-310-0000 17-19-213-012-0000 16-13-310-0000 16-13-310-0000 16-13-310-0000 16-13-310-0000 16-13-310-0000 16-13-310-0000 16-13-310-0000 16-13-310-0000 16-13-310-0000 16-13-310-0000 16-13-310-0000 16-13-310-0000 16-13-310-0000 16-13-310-0000 16-13-310-0000 16-13-310-0000 16-13-310-0000 16-13-310-0000 16-13-310-0000 16-13-310-0000 16-13-310-0000 16-13-310-0000 16-13-310-0000 16-13-310-0000 16-13-310-0000 16-13-310-0000 16-13-311-00000 16-13-311-00000 16-13-113-01-0000 16-13-113-01-0000 16-13-113-01-0000 16-13-113-01-0000 16-13-113-01-0000 16-13-113-01-0000 16-13-113-01-0000 16-11-11-00000 16-11-11-00000 16-11-11-00000 16-11-11-00000 16-11-11-00000 16-11-11-00000 16-11-11-00000 16-11-11-00000 16-11-11-00000 16-11-11-00000 | 149 N LOTUS AVE 166 N LA CROSSE AVE 4604 W HURON ST 4502 W WASHINGTON BLVD 4645 W LAKE ST 4648 W MAYPOLE AVE 1816 W 14TH ST 4009 W JACKSON BLVD 3049 W POLK ST 4052 W CARROLL AVE 4012 W MONROE ST 4311 W GLADYS AVE 1251 W ADAMS ST 1411 W FILLMORE ST 1216 W POLK ST 1216 W POLK ST 225 W HORNOR ST 3103 W MONROE ST 1827 W HASTINGS ST 2844 W LEXINGTON ST 3103 W MONROE ST 1827 W HASTINGS ST 2844 W FLOURION ST 3426 W MONROE ST 4316 W MONROE ST 4316 W MONROE ST 4317 W MADISON ST 4369 W MADISON ST 4369 W MADISON ST 4369 W MADISON ST 4316 W VAN BUREN ST 3356 W ADAMS ST 1127 S MOZART ST 1127 S MOZART ST 1127 S MOZART ST 1128 W ADAMS ST 3103 W FIFTH AVE 8855 W VAN BUREN ST 3531 W MADISON ST 4533 W MADISON ST 4533 W MADISON ST 5331 W MADISON ST 5331 W MADISON ST 5333 W MADISON ST 5331 W HASTINGS ST 4505 W FULTON ST 3312 W LAKE ST 3540 W LAKE ST | Owned by City | RS-3 RT-4 M1-1 RT-4 PMD 9 M1-2 PD 30 RT-4 RT-4 RT-4 RT-4 RT-4 PD 30 RT-4 RM-5 PD 30 RT-4 RM-5 RT-4 RT-4 RT-4 RT-4 RT-4 RT-4 RT-4 RT-4 | 28 AUSTIN 28 AUSTIN 28 AUSTIN 28 AUSTIN 28 WEST GARFIELD PARK 28 AUSTIN 28 WEST GARFIELD PARK 28 AUSTIN 28 WEST GARFIELD PARK 28 EAST GARFIELD PARK 28 EAST GARFIELD PARK 28 WEST GARFIELD PARK 28 NEAR WEST SIDE 28 AUST GARFIELD PARK 28 EAST GARFIELD PARK 28 WEST GARFIELD PARK 28 WEST GARFIELD PARK 28 WEST GARFIELD PARK 28 WEST GARFIELD PARK 28 EAST GARFIELD PARK 28 WEST GARFIELD PARK 28 EAST GARFIELD PARK 28 E | Unverified Unverified Unverified Unverified Unverified Unverified Unverified Verified Verified Verified Verified Verified Verified Unverified Verified Verified Verified Verified Verified Verified | 4/23/1968 - 4/23/1968 - 8/16/1999 - 2/26/1991 - 10/30/1980 - 7/10/1980 - 8/20/1975 |
| 16-09-316-006-0000 16-09-418-017-0000 16-10-303-040-0000 16-10-309-001-0000 16-10-309-001-0000 16-10-315-005-0000 17-19-213-037-0000 16-13-313-005-0000 16-13-313-005-0000 16-15-220-018-0000 16-15-220-018-0000 17-17-213-037-0000 16-15-220-018-0000 17-17-13-05-0000 17-17-13-05-0000 17-18-312-067-0000 16-13-101-0000 16-13-101-0000 16-13-101-0000 16-13-101-0000 16-13-101-0000 16-13-302-0000 16-13-302-0000 16-13-303-0000 16-13-303-0000 16-13-303-0000 16-13-303-0000 16-13-303-0000 16-13-303-0000 16-13-303-0000 16-13-303-0000 16-13-303-0000 16-13-303-0000 16-13-303-0000 16-13-303-0000 16-13-303-0000 16-13-303-0000 16-13-303-0000 16-13-303-0000 16-13-303-0000 16-13-303-0000 16-13-303-0000 16-13-303-0000 16-13-303-0000 16-13-303-0000 16-13-303-0000 16-13-303-0000 16-13-303-0000 16-13-303-0000 16-13-303-0000 16-13-303-0000 16-13-303-0000 16-13-303-0000 16-13-303-0000 16-13-303-0000 16-13-303-0000 16-13-303-0000 16-13-303-0000 16-13-303-0000 16-13-303-0000 16-13-303-0000 16-13-303-0000 16-13-303-00000 16-13-303-00000 16-13-303-00000 16-13-303-00000 16-13-303-00000 16-13-303-00000 16-13-303-00000 16-13-303-00000 16-13-303-00000 16-13-303-00000 16-13-303-00000 16-13-303-00000 16-13-303-00000 16-13-303-000000000000000000000000000000 | 149 N LOTUS AVE 166 N LA CROSSE AVE 4604 W HURON ST 4502 W WASHINGTON BLVD 46458 W LAKE ST 4648 W MAYPOLE AVE 1816 W 14TH ST 4040 W JACKSON BLVD 3049 W POLK ST 4052 W CARROLL AVE 4012 W MONROE ST 4311 W GLADYS AVE 1251 W ADAMS ST 1411 W FILLMORE ST 1216 W POLK ST 2126 W POLK ST 225 W HOSTINGS ST 2841 W LEXINGTON ST 3103 W MONROE ST 1827 W HASTINGS ST 2844 W ROOSEVELT RD 22 S WHIPPLE ST 3007 W MADISON ST 4326 W MONROE ST 4330 S W MADISON ST 4416 W ADAMS ST 4508 W MADISON ST 475 W ADAMS ST 1127 S MOZART ST 1128 S W ADAMS ST 3103 W FIFTH AVE 3855 W VAN BUREN ST 3533 W MADISON ST 15333 W MADISON ST 15333 W MADISON ST 1549 W HASTINGS ST 4505 W FULTON ST 3312 W LAKE ST 33540 W LAKE ST 33540 W ALAKE ST 33540 W ALAKE ST 3353 W WALNUT ST | Owned by City | RS-3 RT-4 PMID 9 MI-1 RT-4 PMID 9 MI-2 PD 30 RT-4 RT-4 RT-4 RT-3 RT-4 PD 30 RT-4 RT-4 PD 30 RT-4 RM-5 PD 30 CI-3 RT-4 RM-5 PD 30 RT-4 RM-5 RT-4 RT-4 RT-4 RT-4 RT-4 RT-4 RT-4 RT-4 | 28 AUSTIN 28 AUSTIN 28 AUSTIN 28 AUSTIN 28 WEST GARFIELD PARK 28 AUSTIN 28 WEST GARFIELD PARK 28 AUSTIN 28 WEST GARFIELD PARK 28 EAST GARFIELD PARK 28 WEST GARFIELD PARK 28 NEAR WEST SIDE 28 EAST GARFIELD PARK 28 WEST GARFIELD PARK 28 WEST GARFIELD PARK 28 WEST GARFIELD PARK 28 EAST GARFIELD PARK 28 WEST GARFIELD PARK 28 EAST GARFIELD PARK 28 E | Unverified Unverified Unverified Unverified Unverified Unverified Unverified Verified Verified Verified Verified Verified Verified Verified Unverified Verified Verified Verified Verified Verified Verified Verified Partially Verified | 4/23/1968 - 4/23/1968 - 8/16/1999 - 2/26/1991 - 10/30/1980 - 7/10/1980 - 8/20/1975 |
| 16-09-316-006-0000 16-09-418-017-0000 16-10-030-400-0000 16-10-326-040-0000 16-10-326-040-0000 16-10-315-005-0000 17-19-213-037-0000 16-13-313-005-0000 16-13-313-005-0000 16-13-313-005-0000 16-15-220-018-0000 17-17-113-051-0000 17-17-113-051-0000 17-17-113-051-0000 17-17-13-051-0000 17-18-312-067-0000 16-13-311-008-0000 16-13-311-008-0000 16-13-310-0000 16-13-310-0000 16-13-310-0000 16-13-307-007-0000 16-13-307-007-0000 16-13-307-007-0000 16-13-307-007-0000 16-13-307-007-0000 16-13-303-0000 16-13-303-0000 16-13-303-0000 16-13-301-00000 16-13-301-00000 16-13-301-00000 16-13-301-00000 16-13-301-00000 16-13-301-00000 16-13-301-00000 16-13-301-00000 16-13-301-00000 16-13-301-00000 16-13-301-00000 16-13-301-00000 16-13-1000000 16-13-1000000 16-11-11-1000000 16-11-11-1000000 16-11-11-1000000 16-11-11-1000000 16-11-11-1000000 16-11-11-1000000 16-11-11-1000000 16-11-11-1000000 16-11-11-1000000 16-11-11-1000000 16-11-11-1000000 16-11-11-1000000 16-11-11-1000000 16-11-11-1000000 16-11-11-1000000 | 149 N LOTUS AVE 166 N LA CROSSE AVE 4604 W HURON ST 4502 W WASHINGTON BLVD 46458 W LAKE ST 4409 W LAKE ST 4409 W LAKE ST 4409 W JAKE ST 4648 W MAYPOLE AVE 1816 W 14TH ST 4012 W MONNOE ST 4012 W MONNOE ST 4311 W GLADYS AVE 1251 W ADAMS ST 1111 W FILLMORE ST 1126 W POLK ST 12841 W LEXINGTON ST 1303 W MONROE ST 1827 W HASTINGS ST 2844 W ROSSEVELT RD 22 S WHIPPLE ST 3007 W MADISON ST 2843 W FLOURNOY ST 4316 W VAN BUREN ST 3356 W ADAMS ST 1127 S MOZART ST 1127 S MOZART ST 1127 S MOZART ST 1127 S MOZART ST 1123 W ADAMS ST 1303 W MADISON ST 1416 W VAN BUREN ST 13356 W ADAMS ST 1056 S FRANCISCO AVE 1115 S MOZART ST 1127 S MOZART ST 1127 S MOZART ST 1323 W HADISON ST 1333 W MADISON ST 1349 W HADISON ST 13531 W MADISON ST 13531 W MADISON ST 1369 W HADISON ST | Owned by City | RS-3 RT-4 PMID 9 M1-1 PMD 9 M1-2 PD 30 RT-4 RT-4 RT-4 RT-4 PD 30 RT-4 RT-4 PD 30 RT-4 PD 30 RT-4 RM-5 PD 30 C1-3 RT-4 RM-5 PD 30 C1-3 RT-4 RM-5 RT-4 RM-5 RT-4 RT-4 RT-4 RT-4 RT-4 RT-4 RT-4 RT-4 | 28 AUSTIN 28 AUSTIN 28 AUSTIN 28 WEST GARFIELD PARK 28 AUSTIN 28 WEST GARFIELD PARK 28 AUSTIN 28 WEST GARFIELD PARK 28 AUSTIN 28 NEAR WEST SIDE 28 WEST GARFIELD PARK 28 NEAR WEST SIDE 28 SAST GARFIELD PARK 28 AUST GARFIELD PARK 28 AUST GARFIELD PARK 28 EAST GARFIELD PARK 28 EAST GARFIELD PARK 28 EAST GARFIELD PARK 28 EAST GARFIELD PARK 28 WEST GARFIELD PARK 28 WEST GARFIELD PARK 28 WEST GARFIELD PARK 28 MEST GARFIELD PARK 28 EAST GARFIELD PARK 28 WEST GARFIELD PARK 28 EAST GARFIELD PARK 28 WEST GARFIELD PARK 28 EAST GARFIELD | Unverified Unverified Unverified Unverified Unverified Unverified Unverified Verified Verified Verified Verified Verified Verified Verified Unverified Verified | 4/23/1968 - 8/16/1999 - 2/26/1991 - 10/30/1980 - 7/10/1980 - 8/20/1975 |
| 16-09-316-006-0000 16-09-418-017-0000 16-10-30-400-0000 16-10-30-400-0000 16-10-309-001-00000 16-10-315-005-00000 16-10-315-005-00000 16-13-313-005-00000 16-13-313-005-00000 16-15-203-018-00000 16-15-203-018-00000 17-18-312-067-00000 16-13-313-005-00000 17-18-312-067-00000 16-13-107-005-00000 16-13-107-005-00000 16-13-107-005-00000 16-13-107-005-00000 16-13-107-005-00000 16-13-107-005-00000 16-13-107-005-00000 16-13-107-005-00000 16-13-107-005-000000 16-13-107-005-0000000000000000000000000000000 | 149 N LOTUS AVE 166 N LA CROSSE AVE 4604 W HURON ST 4502 W WASHINGTON BLVD 4645 W LAKE ST 4648 W MAYPOLE AVE 1816 W 14TH ST 4009 W JACKSON BLVD 3049 W POLK ST 4052 W CARROLL AVE 4012 W MONROE ST 4311 W GLADYS AVE 1251 W ADAMS ST 1411 W FILLMORE ST 1216 W POLK ST 1216 W POLK ST 13103 W MONROE ST 1827 W HASTINGS ST 2844 W LEXINGTON ST 3103 W MONROE ST 1827 W HASTINGS ST 2844 W ROOSEVELT RD 22 S WHIPPLE ST 3007 W MADISON ST 3426 W MONROE ST 4316 W MONROE ST 4319 W MADISON ST 4116 W AND ST 4309 W MADISON ST 4116 W AND ST 4309 W MADISON ST 4116 W AND ST 4309 W MADISON ST 4116 W JAM BUREN ST 3356 W ADAMS ST 1127 S MOZART ST 1127 S MOZART ST 1127 S MOZART ST 1128 W ADAMS ST 3103 W FIFTH AVE 855 W VAM BUREN ST 3531 W MADISON ST 4508 W FULTON ST 4518 W ADAMS ST 4518 W ADAMS ST 3103 W HIFTH AVE 855 W VAM BUREN ST 3531 W MADISON ST 4508 W FULTON ST 3518 W WALNUT ST 4402 W WALNUT ST 4402 W WALNUT ST 4412 W LAKE ST | Owned by City | RS-3 RT-4 M1-1 RT-4 PMD 9 M1-2 PD 30 RT-4 RT-4 RT-4 RT-4 PD 30 RT-4 RT-5 PD 30 RT-4 RM-5 B3-3 RT-4 RM-5 B3-3 RT-4 RM-5 B3-3 RT-4 RM-5 B3-3 RT-4 RT-4 RM-5 B3-3 RT-4 RT-4 RT-4 RT-4 RT-5 RT-4 RT-4 RT-5 RT-4 RT-6 RT-7 RT-1 RT-1 RT-1 RT-1 RT-1 RT-1 RT-1 RT-1 | 28 AUSTIN 28 AUSTIN 28 AUSTIN 28 AUSTIN 28 WEST GARFIELD PARK 28 AUSTIN 28 WEST GARFIELD PARK 28 AUSTIN 28 WEST GARFIELD PARK 28 EAST GARFIELD PARK 28 EAST GARFIELD PARK 28 WEST GARFIELD PARK 28 WEST GARFIELD PARK 28 WEST GARFIELD PARK 28 WEST GARFIELD PARK 28 MEST GARFIELD PARK 28 NEAR WEST SIDE 28 AUST GARFIELD PARK 28 EAST GARFIELD PARK 28 WEST GARFIELD PARK 28 EAST GARFIELD PARK 28 WEST GARFIELD PARK 28 WEST GARFIELD PARK 28 WEST GARFIELD PARK 28 EAST | Unverified Unverified Unverified Unverified Unverified Verified Verified Verified Verified Verified Verified Verified Verified Verified Unverified Verified | 4/23/1968 - 4/23/1968 - 8/16/1999 - 2/26/1991 - 10/30/1980 - 7/10/1980 - 8/20/1975 |
| 16-09-316-006-0000 16-09-418-017-0000 16-10-308-00-0000 16-10-309-001-00000 16-10-309-001-00000 16-10-315-005-00000 17-19-213-037-00000 16-13-313-005-00000 16-13-313-005-00000 16-15-220-018-00000 17-17-13-031-000000 17-17-13-031-00000 17-17-13-031-00000 17-18-312-067-00000 17-18-312-067-00000 16-13-311-008-00000 17-19-213-012-00000 16-13-101-026-00000 16-13-101-026-00000 16-13-101-026-00000 16-13-101-026-00000 16-13-101-026-00000 16-13-101-026-00000 16-13-101-026-00000 16-13-101-026-00000 16-13-101-026-00000 16-13-101-026-00000 16-13-101-026-00000 16-13-101-026-0000000000000000000000000000000 | 149 N LOTUS AVE 166 N LA CROSSE AVE 4604 W HURON ST 4502 W WASHINGTON BLVD 46458 W LAKE ST 4409 W LAKE ST 4409 W LAKE ST 4408 W JAKE ST 4404 W JACKSON BLVD 3049 W POLK ST 4051 W CARROLL AVE 4012 W MONROE ST 4311 W GLADYS AVE 1251 W ADAMS ST 1411 W FILLMORE ST 1215 W POLK ST 1216 W POLK ST 1225 W POLK ST 1225 W HONROE ST 1303 W MONROE ST 1303 W MONROE ST 1327 W HASTINGS ST 2844 W ROOSEVELT RD 22 S WHIPPLE ST 3007 W MADISON ST 3426 W MONROE ST 4309 W MADISON ST 3426 W MONROE ST 4309 W MADISON ST 1315 W ADAMS ST 1127 S MOZART ST 1127 S MOZART ST 1127 S MOZART ST 1127 S MOZART ST 1128 W FLOTRINOY ST 1333 W W HEFTH AVE 3855 W VAN BUREN ST 3333 W MADISON ST 1349 W HASTINGS ST 1349 W HASTINGS ST 1359 W ADAMS ST 1309 W FLOTRINOY ST 1321 W LAKE ST 1332 W LAKE ST 1342 W LAKE ST 1342 W WALNUT ST 1342 W LAKE ST 1345 W LAKE ST | Owned by City | RS-3 RT-4 PMID 9 MI-1 RT-4 PMID 9 MI-2 PD 30 RT-4 RT-4 RT-4 RT-3 RT-4 RT-5 PD 30 C1-3 RT-4 RM-5 PD 30 C1-3 RT-4 RM-5 RT-4 RM-5 B3-2 RT-4 RM-5 B3-3 RT-4 RM-5 B3-3 RT-4 RM-5 B3-2 RT-4 RM-5 B3-3 RT-4 RT-4 RT-4 RT-4 RT-4 RT-4 RT-4 RT-4 | 28 AUSTIN 28 AUSTIN 28 AUSTIN 28 AUSTIN 28 WEST GARFIELD PARK 28 AUSTIN 28 WEST GARFIELD PARK 28 AUSTIN 28 WEST GARFIELD PARK 28 EAST GARFIELD PARK 28 WEST GARFIELD PARK 28 NEAR WEST SIDE 28 NEAR WEST SIDE 28 NEAR WEST SIDE 28 NEAR WEST SIDE 28 SAT GARFIELD PARK 28 EAST GARFIELD PARK 28 WEST GARFIELD PARK 28 WEST GARFIELD PARK 28 EAST GARFIELD PARK 2 | Unverified Unverified Unverified Unverified Unverified Unverified Unverified Verified Verified Verified Verified Verified Verified Verified Unverified Verified Unverified Verified Verified Verified Verified Verified Unverified | 4/23/1968 - 8/16/1999 - 2/26/1991 - 10/30/1980 - 7/10/1980 - 8/20/1975 |
| 16-09-316-006-0000 16-09-418-017-0000 16-10-030-400-0000 16-10-326-040-0000 16-10-326-040-0000 16-10-315-005-0000 17-19-213-037-0000 16-13-313-005-0000 16-13-313-005-0000 16-13-313-005-0000 16-15-220-018-0000 17-17-113-051-0000 17-17-113-051-0000 17-17-113-051-0000 17-17-13-051-0000 17-18-312-067-0000 16-13-311-008-0000 16-13-311-008-0000 16-13-311-008-0000 16-13-310-0000 16-13-310-0000 16-13-310-0000 16-13-307-007-0000 16-13-307-007-0000 16-13-307-007-0000 16-13-307-007-0000 16-13-307-007-0000 16-13-303-0000 16-13-303-0000 16-13-303-0000 16-13-301-00000 16-13-301-00000 16-13-301-00000 16-13-301-00000 16-13-301-00000 16-13-301-00000 16-13-301-00000 16-13-301-00000 16-13-301-00000 16-13-301-00000 16-13-1000000 16-11-11-1000000 16-11-11-1000000 16-11-11-1000000 16-11-11-1000000 16-11-11-1000000 16-11-11-1000000 16-11-11-1000000 16-11-11-1000000 16-11-11-1000000 16-11-11-1000000 16-11-11-1000000 16-11-11-1000000 16-11-11-1000000 16-11-11-1000000 16-11-11-1000000 16-11-11-1000000 16-11-11-1000000 16-11-11-1000000 | 149 N LOTUS AVE 166 N LA CROSSE AVE 4604 W HURON ST 4502 W WASHINGTON BLVD 46458 W LAKE ST 4409 W LAKE ST 4409 W LAKE ST 4409 W LAKE ST 4409 W JACKSON BLVD 3049 W POLK ST 4012 W OMNOROE ST 4311 W GLADYS AVE 1251 W ADAMS ST 1111 W FILLMORE ST 1125 W POLK ST 12841 W LEXINGTON ST 1303 W MONROE ST 1827 W HASTINGS ST 2844 W ROSSEVELT RD 22 S WHIPPLE ST 3007 W MADISON ST 24843 W FLOURNOY ST 34026 W MONROE ST 1410 W AND BUREN ST 1355 W ADAMS ST 1127 S MOZART ST 1127 S MOZART ST 1127 S MOZART ST 1127 S MOZART ST 1128 W ADAMS ST 1303 W MADISON ST 1418 W YAN BUREN ST 13356 W ADAMS ST 1026 S FRANCISCO AVE 1115 S MOZART ST 1127 S MOZART ST 1127 S MOZART ST 1333 W MADISON ST 1439 W HASTINGS ST 15331 W MADISON ST 1849 W HASTINGS ST 15331 W MADISON ST 1849 W HASTINGS ST 1530 W HASTINGS ST 1531 W MADISON ST 13412 W LAKE ST 1352 W WALNUT ST 14128 W LAKE ST 13549 W WALNUT ST 14128 W LAKE ST 14357 W CARROLL AVE 18522 W WASHINGTON BLVD | Owned by City | RS-3 RT-4 M1-1 RT-4 PMD 9 M1-2 PD 30 RT-4 RT-4 RT-4 RT-4 PD 30 RT-4 RT-4 PD 30 RT-4 RM-5 PD 30 C1-3 RT-4 RM-5 PD 30 C1-3 RT-4 RM-5 RT-4 RM-5 B3-3 RT-4 RT-4 RT-4 RT-4 RT-4 RT-4 RT-4 RT-4 | 28 AUSTIN 28 AUSTIN 28 AUSTIN 28 WEST GARFIELD PARK 28 AUSTIN 28 WEST GARFIELD PARK 28 AUSTIN 28 WEST GARFIELD PARK 28 AUSTIN 28 NEAR WEST SIDE 28 WEST GARFIELD PARK 28 NEAR WEST SIDE 28 SAST GARFIELD PARK 28 AUST GARFIELD PARK 28 AUST GARFIELD PARK 28 EAST GARFIELD PARK 28 EAST GARFIELD PARK 28 EAST GARFIELD PARK 28 WEST GARFIELD PARK 28 WEST GARFIELD PARK 28 WEST GARFIELD PARK 28 MEST GARFIELD PARK 28 MEST GARFIELD PARK 28 EAST GARFIELD PARK 28 MEST GARFIELD PARK 28 WEST GARFIELD PARK 28 WEST GARFIELD PARK 28 WEST GARFIELD PARK 28 WEST GARFIELD PARK 28 EAST GARFIELD | Unverified Unverified Unverified Unverified Unverified Unverified Unverified Verified Verified Verified Verified Verified Verified Unverified Verified | 4/23/1968 - 8/16/1999 - 2/26/1991 - 10/30/1980 - 7/10/1980 - 8/20/1975 |
| 16-09-316-006-0000 16-09-418-017-0000 16-10-308-00-0000 16-10-309-001-00000 16-10-309-001-00000 16-10-315-005-00000 17-19-213-037-00000 16-13-313-005-00000 16-13-313-005-00000 16-15-203-013-00000 16-15-203-013-0000000000000000000000000000000 | 149 N LOTUS AVE 166 N LA CROSSE AVE 4604 W HURON ST 4502 W WASHINGTON BLVD 4645 W LAKE ST 4648 W MAYPOLE AVE 1816 W 14TH ST 4009 W JACKSON BLVD 3049 W POLK ST 4052 W CARROLL AVE 4012 W MONROE ST 4311 W GLADYS AVE 1251 W ADAMS ST 1411 W FILLMORE ST 1216 W POLK ST 1216 W POLK ST 13103 W MONROE ST 1827 W HASTINGS ST 2841 W LEXINGTON ST 3103 W MONROE ST 1827 W HASTINGS ST 2844 W ROOSEVELT RD 22 S WHIPPLE ST 3007 W MADISON ST 3426 W MONROE ST 4319 W MADISON ST 4319 W MADISON ST 4319 W MADISON ST 1358 W ADAMS ST 1127 S MOZART ST 1127 S MOZART ST 1127 S MOZART ST 1127 S MOZART ST 1128 W ADAMS ST 3103 W FIFTH AVE 8355 W VAM BUREN ST 3531 W MADISON ST 4508 W FULTON ST 4509 W FULTON ST 4519 W FLOURNOY ST 4519 W FLOURNOY ST 4519 W FLOURNOY ST 4519 W HOURNOY ST 4528 W ADAMS ST 3533 W MADISON ST 4533 W WALSON ST 4534 W HASTINGS ST 4505 W FULTON ST 3531 W MADISON ST 4535 W VALKE ST 3534 W LAKE ST 3535 W VALKE ST 3535 W VALKE ST 3457 W CARROLL AVE 3822 W WASHINGTON BLVD 131 N KEELER AVE | Owned by City | RS-3 RT-4 M1-1 RT-4 PMD 9 M1-2 PD 30 RT-4 RT-4 RT-4 RT-3 RT-4 PD 30 RT-4 RM-5 PD 30 RT-4 RM-5 B3-3 RT-4 RM-5 B3-3 RT-4 RM-5 B3-3 RT-4 RM-5 B3-3 RT-4 RT-4 RT-4 RT-4 RT-4 RT-4 RT-4 RT-4 | 28 AUSTIN 28 AUSTIN 28 AUSTIN 28 AUSTIN 28 WEST GARFIELD PARK 28 AUSTIN 28 WEST GARFIELD PARK 28 AUSTIN 28 WEST GARFIELD PARK 28 EAST GARFIELD PARK 28 EAST GARFIELD PARK 28 WEST GARFIELD PARK 28 WEST GARFIELD PARK 28 WEST GARFIELD PARK 28 WEST GARFIELD PARK 28 MEST SIDE 28 NEAR WEST SIDE 28 NEAR WEST SIDE 28 NEAR WEST SIDE 28 NEAR WEST SIDE 28 SATS GARFIELD PARK 28 EAST GARFIELD PARK 28 WEST GARFIELD PARK 28 WEST GARFIELD PARK 28 WEST GARFIELD PARK 28 EAST G | Unverified Unverified Unverified Unverified Unverified Unverified Unverified Verified Verified Verified Verified Verified Verified Unverified Verified Verified Verified Verified Verified Verified Verified Unverified | 4/23/1968 - 8/16/1999 - 2/26/1991 - 10/30/1980 - 7/10/1980 - 8/20/1975 |
| 16-09-316-006-0000 16-09-418-017-0000 16-10-308-00-0000 16-10-309-001-00000 16-10-309-001-00000 16-10-315-005-00000 17-19-213-037-00000 16-13-313-005-00000 16-13-313-005-00000 16-15-220-018-00000 17-17-13-031-00000 17-17-13-031-00000 17-17-13-031-00000 17-18-312-067-00000 17-18-312-067-00000 17-18-312-067-00000 16-13-311-008-00000 17-19-213-012-00000 16-13-101-026-00000 16-13-101-026-00000 16-13-101-026-00000 16-13-101-026-00000 16-13-101-026-00000 16-13-101-026-00000 16-13-101-026-00000 16-13-101-026-00000 16-13-101-026-00000 16-13-101-026-00000 16-13-101-026-00000 16-13-101-026-00000 16-13-101-026-00000 16-13-101-026-00000 16-13-101-026-00000 16-13-101-026-00000 16-13-101-000000 16-13-101-000000 16-13-101-000000000000000000000000000000 | 149 N LOTUS AVE 166 N LA CROSSE AVE 4604 W HURON ST 4502 W WASHINGTON BLVD 46458 W LAKE ST 4409 W LAKE ST 4409 W LAKE ST 4409 W JAKE ST 4404 W JACKSON BLVD 3049 W POLK ST 4012 W MONROE ST 4311 W GLADYS AVE 1251 W ADAMS ST 1411 W FILLMORE ST 1215 W POLK ST 1216 W POLK ST 1225 W HOLK ST 1225 W HOLK ST 1230 W MONROE ST 1303 W MONROE ST 1302 W HOSEVELT RD 122 S WHIPPLE ST 1300 W MONROE ST 1327 W HASTINGS ST 2844 W ROOSEVELT RD 122 S WHIPPLE ST 1307 W MODISON ST 1426 W MONROE ST 1421 W HASTINGS ST 1426 W MONROE ST 14308 W MADISON ST 1426 W MONROE ST 14308 W MADISON ST 1416 W LOWNOY ST 1326 W ADAMS ST 1127 S MOZART ST 1127 S MOZART ST 1127 S MOZART ST 1127 S MOZART ST 1128 W FLOTRINOY ST 1303 W FIFTH AVE 1353 W WADISON ST 1353 W WADISON ST 1353 W MADISON ST 1353 W WADISON ST 1353 W MADISON ST 1353 W MADISON ST 1353 W MADISON ST 1353 W WADISON ST 1369 W WASTINGS ST 1450 W WALNUT ST 1428 W LAKE ST | Owned by City | RS-3 RT-4 PMID 9 MI-1 RT-4 PMID 9 MI-2 PD 30 RT-4 RT-4 RT-4 RT-3 RT-4 RT-5 PD 30 C1-3 RT-4 RM-5 PD 30 C1-3 RT-4 RM-5 RT-4 RT-4 RT-4 RT-4 RT-4 RT-4 RT-4 RT-4 | 28 AUSTIN 28 AUSTIN 28 AUSTIN 28 WEST GARFIELD PARK 28 AUSTIN 28 WEST GARFIELD PARK 28 NEAR WEST SIDE 28 NEAR WEST SIDE 28 NEAR WEST SIDE 28 NEAR WEST SIDE 28 SAST GARFIELD PARK 28 EAST GARFIELD PARK 28 EAST GARFIELD PARK 28 TO ARTIFLED PARK 28 EAST GARFIELD PARK 28 WEST GARFIELD PARK 28 WEST GARFIELD PARK 28 WEST GARFIELD PARK 28 EAST GARFIELD PARK | Unverified Unverified Unverified Unverified Unverified Unverified Unverified Unverified Verified Verified Verified Verified Verified Verified Unverified | 4/23/1968 - 8/16/1999 - 2/26/1991 - 10/30/1980 - 7/10/1980 - 8/20/1975 |
| 16-09-316-006-0000 16-09-418-017-0000 16-10-308-00-0000 16-10-309-001-00000 16-10-309-001-00000 16-10-315-005-00000 17-19-213-037-00000 16-13-313-005-00000 16-13-313-005-00000 16-15-203-013-00000 16-15-203-013-0000000000000000000000000000000 | 149 N LOTUS AVE 166 N LA CROSSE AVE 4604 W HURON ST 4502 W WASHINGTON BLVD 4645 W LAKE ST 4648 W MAYPOLE AVE 1816 W 14TH ST 4009 W JACKSON BLVD 3049 W POLK ST 4052 W CARROLL AVE 4012 W MONROE ST 4311 W GLADYS AVE 1251 W ADAMS ST 1411 W FILLMORE ST 12154 W ADAMS ST 1411 W FILLMORE ST 12154 W ADAMS ST 1411 W FILLMORE ST 1225 W POLK ST 225 W HONNORE ST 1827 W HASTINGS ST 1827 W HASTINGS ST 1828 W HASTINGS ST 1828 W HONNORE ST 1828 W HONNORE ST 1829 W HASTINGS ST 1821 W HASTINGS ST 1824 W ROOSEVELT RD 22 S WHIPPLE ST 3007 W MADISON ST 1840 W MONROE ST 1850 W ADAMS ST 115 S MOZART ST 1127 S MOZART ST 1127 S MOZART ST 1127 S MOZART ST 1127 S MOZART ST 1128 W ADAMS ST 1033 W MADISON ST 1413 W ADAMS ST 1031 W MADISON ST 18313 W MADISON ST 1849 W HASTINGS ST 4505 W FULUTON ST 1849 W HASTINGS ST 1850 W LAKE ST 1852 W WASHINGTON BLVD 131 N KEELER AVE 213 N PULASKI RD 3355 W LAKE ST | Owned by City | RS-3 RT-4 M1-1 RT-4 PMD 9 M1-2 PD 30 RT-4 RT-4 RT-4 RT-3 RT-4 PD 30 RT-4 RM-5 PD 30 RT-4 RM-5 B3-3 RT-4 RM-5 B3-3 RT-4 RM-5 B3-3 RT-4 RM-5 B3-3 RT-4 RT-4 RT-4 RT-4 RT-4 RT-4 RT-4 RT-4 | 28 AUSTIN 28 AUSTIN 28 AUSTIN 28 AUSTIN 28 WEST GARFIELD PARK 28 AUSTIN 28 WEST GARFIELD PARK 28 AUSTIN 28 WEST GARFIELD PARK 28 EAST GARFIELD PARK 28 EAST GARFIELD PARK 28 WEST GARFIELD PARK 28 WEST GARFIELD PARK 28 WEST GARFIELD PARK 28 WEST GARFIELD PARK 28 MEST SIDE 28 NEAR WEST SIDE 28 NEAR WEST SIDE 28 NEAR WEST SIDE 28 NEAR WEST SIDE 28 SATS GARFIELD PARK 28 EAST GARFIELD PARK 28 WEST GARFIELD PARK 28 WEST GARFIELD PARK 28 WEST GARFIELD PARK 28 EAST G | Unverified Unverified Unverified Unverified Unverified Unverified Unverified Verified Verified Verified Verified Verified Verified Unverified Verified Verified Verified Verified Verified Verified Verified Unverified | 4/23/1968 - 8/16/1999 - 2/26/1991 - 10/30/1980 - 7/10/1980 - 8/20/1975 |
| 16-09-316-006-0000 16-09-418-017-0000 16-10-30-400-0000 16-10-30-400-0000 16-10-309-001-00000 16-10-315-005-00000 16-10-315-005-00000 16-13-313-005-00000 16-15-213-033-00000 16-15-203-033-0000 16-15-203-033-00000 16-15-203-033-00000 16-15-203-033-00000 17-17-17-13-05-00000 17-17-17-13-05-00000 17-17-13-13-05-00000 17-17-13-13-05-00000 17-19-213-012-00000 16-13-310-000000000000000000000000000000 | 149 N LOTUS AVE 166 N LA CROSSE AVE 4604 W HURON ST 4502 W WASHINGTON BLVD 46458 W LAKE ST 4409 W LAKE ST 4409 W LAKE ST 4409 W JAKE ST 4404 W JACKSON BLVD 3049 W POLK ST 4012 W MONROE ST 4311 W GLADYS AVE 1251 W ADAMS ST 1411 W FILLMORE ST 1215 W POLK ST 1216 W POLK ST 1225 W HOLK ST 1225 W HOLK ST 1230 W MONROE ST 1303 W MONROE ST 1302 W HOSEVELT RD 122 S WHIPPLE ST 1300 W MONROE ST 1327 W HASTINGS ST 2844 W ROOSEVELT RD 122 S WHIPPLE ST 1307 W MODISON ST 1426 W MONROE ST 1421 W HASTINGS ST 1426 W MONROE ST 14308 W MADISON ST 1426 W MONROE ST 14308 W MADISON ST 1416 W LOWNOY ST 1326 W ADAMS ST 1127 S MOZART ST 1127 S MOZART ST 1127 S MOZART ST 1127 S MOZART ST 1128 W FLOTRINOY ST 1303 W FIFTH AVE 1353 W WADISON ST 1353 W WADISON ST 1353 W MADISON ST 1353 W WADISON ST 1353 W MADISON ST 1353 W MADISON ST 1353 W MADISON ST 1353 W WADISON ST 1369 W WASTINGS ST 1450 W WALNUT ST 1428 W LAKE ST | Owned by City | RS-3 RT-4 M1-1 RT-4 PMD 9 M1-2 PD 30 RT-4 RT-4 RT-4 RT-4 RT-4 PD 30 RT-4 RM-5 PD 30 RT-4 RM-5 RT-4 RT-4 RT-4 RT-4 RT-4 RT-4 RT-4 RT-4 | 28 AUSTIN 28 AUSTIN 28 AUSTIN 28 AUSTIN 28 WEST GARFIELD PARK 28 AUSTIN 28 WEST GARFIELD PARK 28 AUSTIN 28 WEST GARFIELD PARK 28 AUSTIN 28 NEAR WEST SIDE 28 WEST GARFIELD PARK 28 EAST GARFIELD PARK 28 WEST GARFIELD PARK 28 WEST GARFIELD PARK 28 WEST GARFIELD PARK 28 MEST SIDE 28 NEAR WEST SIDE 28 NORTH LAWNDALE 28 EAST GARFIELD PARK 28 MEST GARFIELD PARK 28 EAST GARFIELD PARK 28 WEST GARFIELD PARK 28 WEST GARFIELD PARK 28 WEST GARFIELD PARK 28 EAST GARFIELD PARK 28 MEST GARFIELD PARK 28 EAST GARFIELD PARK 28 EAST GARFIELD PARK 28 WEST GARFIELD PARK 28 WEST GARFIELD PARK 28 WEST GARFIELD PARK 28 EAST GARFIELD PARK 28 WEST GARFIELD PARK 28 EAST GAR | Unverified Unverified Unverified Unverified Unverified Unverified Unverified Verified Verified Verified Verified Verified Verified Unverified | 4/23/1968 - 8/16/1999 - 2/26/1991 - 10/30/1980 - 7/10/1980 - 8/20/1975 |

| 16-11-411-059-0000 | 3350 W LAKE ST | Owned by City - | B3-3 | 28 EAST GARFIELD PARK | Unverified - | - |
|------------------------------------------|--------------------------------------------|------------------------------------|---------------|------------------------------------------------|--------------------------------------------|---------------------------|
| 16-11-411-061-0000 | 3346 W LAKE ST | Owned by City - | B3-3 | 28 EAST GARFIELD PARK | Unverified - | - |
| 16-10-403-039-0000 | 4000 W CARROLL AVE | Owned by City - | RS-3 | 28 WEST GARFIELD PARK | Unverified - | - |
| 16-09-402-008-0000 | 4852 W LAKE ST | Owned by City - | | 28 AUSTIN | Unverified - | - |
| 16-11-400-002-0000 | 345 N CENTRAL PARK AVE | Owned by City - Owned by City - | | 28 EAST GARFIELD PARK | Unverified - | - |
| 16-11-402-035-0000 16-11-404-025-0000 | 3234 W CARROLL AVE 3454 W FULTON BLVD | Owned by City - Owned by City - | M1-2 RT-4 | 28 EAST GARFIELD PARK 28 EAST GARFIELD PARK | Unverified - Unverified - | - |
| 16-11-404-040-0000 | 3414 W FULTON BLVD | Owned by City - | RT-4 | 28 EAST GARFIELD PARK | Unverified - | _ |
| 16-11-412-033-0000 | 3201 W LAKE ST | Owned by City - | C1-3 | 28 EAST GARFIELD PARK | Unverified - | _ |
| 16-11-305-022-0000 | 3942 W MAYPOLE AVE | Owned by City - | M1-2 | 28 WEST GARFIELD PARK | Unverified - | - |
| 16-16-205-043-0000 | 4920 W ADAMS ST | Owned by City - | RT-4 | 28 AUSTIN | Verified | 10/19/1979 - |
| 16-15-103-017-0000 | 4456 W MONROE ST | Owned by City - | RT-4 | 28 WEST GARFIELD PARK | Unverified - | - |
| 16-15-105-021-0000 | 4603 W MONROE ST | Owned by City - | RS-3 | 28 AUSTIN | Unverified - | = |
| 16-15-107-041-0000 | 4412 W WILCOX ST | Owned by City - | RT-4 | 28 WEST GARFIELD PARK | Unverified - | = |
| 16-15-110-004-0000 | 4525 W WILCOX ST | Owned by City - | RT-4 | 28 WEST GARFIELD PARK | Unverified - | - |
| 16-16-208-002-0000 | 4937 W ADAMS ST | Owned by City - | RT-4 | 28 AUSTIN | Unverified - | - |
| 16-10-420-037-0000 | 4122 W WASHINGTON BLVD | Owned by City - | RT-4 | 28 WEST GARFIELD PARK | Partially Verified | 5/12/1987 - |
| 16-10-421-007-0000 | 4045 W WEST END AVE | Owned by City - | RT-4 | 28 WEST GARFIELD PARK | Unverified - | - |
| 16-11-307-002-0000 | 209 N PULASKI RD | Owned by City - | B3-2 | 28 WEST GARFIELD PARK | Unverified - | = |
| 16-11-308-028-0000 | 3842 W WEST END AVE | Owned by City - | RM-5 | 28 WEST GARFIELD PARK | Partially Verified | 3/9/1982 - |
| 16-11-308-029-0000 | 3838 W WEST END AVE | Owned by City - | RM-5 | 28 WEST GARFIELD PARK | Partially Verified | 8/23/1977 - |
| 17-19-213-030-0000 | 1836 W 14TH ST | Owned by City - | | 28 NEAR WEST SIDE | Verified | 2/27/1979 - |
| 16-24-201-020-0000 16-10-407-012-0000 | 1210 S WASHTENAW AVE 4031 W CARROLL AVE | Owned by City - Owned by City - | C2-2 M1-2 | 28 NORTH LAWNDALE 28 WEST GARFIELD PARK | Unverified - Unverified - | - |
| 16-10-405-005-0000 | 4249 W CARROLL AVE | Owned by City - | RS-3 | 28 WEST GARFIELD PARK | Unverified - | - |
| 16-10-405-006-0000 | 4247 W CARROLL AVE | Owned by City - | RS-3 | 28 WEST GARFIELD PARK | Unverified - | |
| 16-24-209-011-0000 | 1313 S TALMAN AVE | Owned by City - | RT-4 | 28 NORTH LAWNDALE | Unverified - | _ |
| 16-14-202-034-0000 | 3334 W MONROE ST | Owned by City - | RM-5 | 28 EAST GARFIELD PARK | Verified | 3/1/1973 - |
| 16-09-313-035-0000 | 232 N LARAMIE AVE | Owned by City - | RS-3 | 28 AUSTIN | Verified | 4/1/1992 - |
| 16-09-231-035-0000 | 4854 W KINZIE ST | Owned by City - | | 28 AUSTIN | Unverified - | - |
| 16-13-418-018-0000 | 2601 W TAYLOR ST | Owned by City - | C3-2 | 28 NORTH LAWNDALE | Verified | 3/18/1999 - |
| 16-09-315-095-0000 | 155 N PINE AVE | Owned by City - | RS-3 | 28 AUSTIN | Unverified - | - |
| 16-09-419-013-0000 | 172 N CICERO AVE | Owned by City - | B3-2 | 28 AUSTIN | Unverified - | - |
| 16-09-419-014-0000 | 164 N CICERO AVE | Owned by City - | B3-2 | 28 AUSTIN | Unverified - | - |
| 16-10-102-007-0000 | 705 N CICERO AVE | Owned by City - | C1-1 | 28 AUSTIN | Unverified - | - |
| 16-10-102-008-0000 | 701 N CICERO AVE | Owned by City - | C1-1 | 28 AUSTIN | Unverified - | - |
| 16-10-103-010-0000 | 4635 W SUPERIOR ST | Owned by City - | M1-1 | 28 AUSTIN | Unverified - | - |
| 16-10-106-019-0000 | 4711 W ERIE ST | Owned by City - | RS-3 | 28 AUSTIN | Unverified - | - |
| 16-10-107-005-0000 | 4647 W ERIE ST | Owned by City - | | 28 AUSTIN | Unverified - | - |
| 16-13-114-001-0000 | 3065 W FIFTH AVE | Owned by City - | C1-2 | 28 EAST GARFIELD PARK | Unverified - | |
| 16-11-411-003-0000 | 3353 W WALNUT ST | Owned by City - | RT-4 | 28 EAST GARFIELD PARK | Verified | 9/7/1976 - |
| 16-15-215-002-0000 | 4055 W ADAMS ST | Owned by City - | RT-4 | 28 WEST GARFIELD PARK | Partially Verified | 3/11/1977 - |
| 16-13-213-001-0000 | 2659 W ADAMS ST | Owned by City - | RT-4 | 28 EAST GARFIELD PARK | Unverified - | - |
| 16-13-329-024-0000 | 1124 S FRANCISCO AVE | Owned by City - | RT-4 RT-4 | 28 NORTH LAWNDALE | Unverified - | - |
| 16-13-330-017-0000 16-13-326-003-0000 | 1140 S MOZART ST 1107 S ALBANY AVE | Owned by City - Owned by City - | RT-4 | 28 NORTH LAWNDALE 28 NORTH LAWNDALE | Unverified - Unverified - | |
| 17-20-116-009-0000 | 1421 S ASHLAND AVE | Owned by City - | | 28 NEAR WEST SIDE | Unverified - | _ |
| 16-13-107-016-0000 | 3133 W MONROE ST | Owned by City - | RM-5 | 28 EAST GARFIELD PARK | Unverified - | |
| 16-13-326-034-0000 | 1142 S WHIPPLE ST | Owned by City - | C1-3 | 28 NORTH LAWNDALE | Unverified - | - |
| 16-13-100-040-0000 | 3120 W MONROE ST | Owned by City - | RM-5 | 28 EAST GARFIELD PARK | Unverified - | - |
| 16-13-322-010-0000 | 2934 W FILLMORE ST | Owned by City - | RT-4 | 28 NORTH LAWNDALE | Unverified - | - |
| 16-13-322-024-0000 | 2900 W FILLMORE ST | Owned by City - | RT-4 | 28 NORTH LAWNDALE | Unverified - | - |
| 16-13-327-019-0000 | 1104 S SACRAMENTO BLVD | Owned by City - | RT-4 | 28 NORTH LAWNDALE | Unverified - | - |
| 16-13-412-010-0000 | 2745 W POLK ST | Owned by City - | RT-4 | 28 EAST GARFIELD PARK | Unverified - | = |
| 16-14-202-030-0000 | 3344 W MONROE ST | Owned by City - | RM-5 | 28 EAST GARFIELD PARK | Unverified - | - |
| 16-15-132-019-0000 | 521 S KILBOURN AVE | Owned by City - | M1-2 | 28 WEST GARFIELD PARK | Unverified - | - |
| 16-15-222-017-0000 | 4115 W GLADYS AVE | Owned by City - | RT-4 | 28 WEST GARFIELD PARK | Unverified - | - |
| 16-15-207-041-0000 | 4010 W WILCOX ST | Owned by City - | RT-4 | 28 WEST GARFIELD PARK | Unverified - | - |
| 16-13-331-001-0000 | 1101 S MOZART ST | Owned by City - | RT-4 | 28 NORTH LAWNDALE | Unverified - | - |
| 16-13-404-021-0000 | 721 S CALIFORNIA AVE | Owned by City - | B3-2 | 28 EAST GARFIELD PARK | Unverified - | - |
| 16-13-303-039-0000 | 2812 W FLOURNOY ST | Owned by City - | RT-4 | 28 EAST GARFIELD PARK | Unverified - | - |
| 16-15-123-012-0000 | 4503 W GLADYS AVE | Owned by City - | RT-4 | 28 WEST GARFIELD PARK | Unverified - | - |
| 16-14-200-010-0000 | 3525 W MADISON ST | Owned by City - | B3-3 RT-4 | 28 EAST GARFIELD PARK | Unverified - Unverified - | - |
| 16-15-218-040-0000 17-19-213-016-0000 | 4110 W GLADYS AVE 1817 W HASTINGS ST | Owned by City - Owned by City - | PD 30 | 28 WEST GARFIELD PARK 28 NEAR WEST SIDE | Verified - | 4/30/1970 - |
| 17-19-213-010-0000 | 1801 W HASTINGS ST | Owned by City - | PD 30 | 28 NEAR WEST SIDE | Verified | 12/12/1986 - |
| 16-16-213-002-0000 | 5093 W JACKSON BLVD | Owned by City - | RT-4 | 28 AUSTIN | Verified | 12/27/2016 - |
| 16-10-103-021-0000 | 4603 W SUPERIOR ST | Owned by City - | | 28 AUSTIN | Unverified - | 12/27/2010 |
| 16-13-322-002-0000 | 2956 W FILLMORE ST | Owned by City - | RT-4 | 28 NORTH LAWNDALE | Partially Verified | 6/8/1976 - |
| 16-13-101-006-0000 | 3027 W MADISON ST | Owned by City - | B3-3 | 28 EAST GARFIELD PARK | Unverified - | -, -, |
| 16-14-202-031-0000 | 3340 W MONROE ST | Owned by City - | RM-5 | 28 EAST GARFIELD PARK | Partially Verified | 3/1/1973 - |
| 16-15-205-043-0000 | 4202 W WILCOX ST | Owned by City - | RT-4 | 28 WEST GARFIELD PARK | Unverified - | - |
| 16-13-107-025-0000 | 3115 W MONROE ST | Owned by City - | RM-5 | 28 EAST GARFIELD PARK | Partially Verified | 8/14/1987 - |
| 16-15-206-023-0000 | 4101 W MONROE ST | Owned by City - | RT-4 | 28 WEST GARFIELD PARK | Partially Verified | 5/19/1999 - |
| 16-15-132-010-0000 | 4435 W CONGRESS PKWY | Owned by City - | RT-4 | 28 WEST GARFIELD PARK | Partially Verified | 1/24/1975 - |
| 16-15-201-035-0000 | 4212 W MONROE ST | Owned by City - | RT-4 | 28 WEST GARFIELD PARK | Unverified - | - |
| 16-10-104-002-0000 | 653 N CICERO AVE | Owned by City - | | 28 AUSTIN | Unverified - | - |
| 16-14-206-001-0000 | 3361 W MONROE ST | Owned by City - | RM-5 | 28 EAST GARFIELD PARK | Partially Verified | 3/17/1988 - |
| 16-13-107-051-0000 | 3102 W FIFTH AVE | Owned by City - | C1-3 | 28 EAST GARFIELD PARK | Partially Verified | 8/22/1977 - |
| 16-15-210-041-0000 | 4108 W ADAMS ST | Owned by City - | RT-4 | 28 WEST GARFIELD PARK | Unverified - | |
| 16-13-129-036-0000 16-15-220-044-0000 | 3124 W HARRISON ST 4334 W VAN BUREN ST | Owned by City - | B3-3 RT-4 | 28 EAST GARFIELD PARK 28 WEST GARFIELD PARK | Partially Verified | 6/30/1971 - 2/9/1977 - |
| 16-13-404-023-0000 | 725 S CALIFORNIA AVE | Owned by City - Owned by City - | B3-2 | 28 EAST GARFIELD PARK | Partially Verified Partially Verified | 4/23/1987 - |
| 16-09-411-020-0000 | 224 N LA CROSSE AVE | Owned by City - | RT-4 | 28 AUSTIN | Unverified - | 4/23/1987 |
| 16-09-313-022-0000 | 145 N LATROBE AVE | Owned by City - | RS-3 | 28 AUSTIN | Partially Verified - | |
| 16-13-129-025-0000 | 3154 W HARRISON ST | Owned by City - | C1-3 | 28 EAST GARFIELD PARK | Partially Verified | 6/30/1971 - |
| 16-09-323-035-0000 | 5250 W MADISON ST | Owned by City - | B3-2 | 28 AUSTIN | Partially Verified - | -,,,- |
| 17-19-205-023-0000 | 1230 S WOOD ST | Owned by City - | PD 30 | 28 NEAR WEST SIDE | Partially Verified - | - |
| 17-19-100-004-0000 | 2347 W ROOSEVELT RD | Owned by City - | C1-2 | 28 NEAR WEST SIDE | Unverified - | - |
| 16-10-322-008-0000 | 4439 W MAYPOLE AVE | Owned by City - | RT-4 | 28 WEST GARFIELD PARK | Unverified - | = |
| 16-13-327-035-0000 | 3018 W ROOSEVELT RD | Owned by City - | C1-3 | 28 NORTH LAWNDALE | Partially Verified | 5/8/1973 - |
| 16-15-216-019-0000 | 4307 W JACKSON BLVD | Owned by City - | RT-4 | 28 WEST GARFIELD PARK | Partially Verified | 4/10/1980 - |
| 16-13-129-048-0000 | 3156 W HARRISON ST | Owned by City - | | 28 EAST GARFIELD PARK | Partially Verified | 6/30/1971 - |
| 16-14-228-023-0000 | 3256 W CONGRESS PKWY | Owned by City - | RM-5 | 28 EAST GARFIELD PARK | Unverified - | = |
| 16-13-129-046-0000 | 3158 W HARRISON ST | Owned by City - | C1-3 | 28 EAST GARFIELD PARK | Partially Verified | 6/30/1971 - |
| 16-15-215-036-0000 | 4026 W JACKSON BLVD | Owned by City - | RT-4 | 28 WEST GARFIELD PARK | Partially Verified | 11/14/1989 - |
| 16-15-120-009-0000 | 4437 W JACKSON BLVD | Owned by City - | RT-4 | 28 WEST GARFIELD PARK | Partially Verified | 12/23/1987 - |
| 16-14-113-012-0000 | 3852 W CONGRESS PKWY | Owned by City - | RM-5 RT-4 | 28 WEST GARFIELD PARK 28 EAST GARFIELD PARK | Partially Verified Partially Verified | 6/8/1987 - |
| 16-13-404-006-0000 | | | | | | 3/28/1978 - |
| 17-10-205-042 0000 | 2743 W FLOURNOY ST | Owned by City - | | | | ., ., . |
| 17-19-205-042-0000 16-15-222-005-0000 | 1822 W 13TH ST 4147 W GLADYS AVE | Owned by City - Owned by City - | PD 30 RT-4 | 28 NEAR WEST SIDE 28 WEST GARFIELD PARK | Partially Verified - Partially Verified | 3/6/1986 - |

| 6-09-315-006-0000 | 143 N PINE AVE | Owned by City - | RT-4 | 28 AUSTIN | Unverified - | - |
|---------------------------------------------------------------------------------------------|------------------------------------------|------------------------------------|----------------|------------------------------------------------|----------------------------------------------------------------|-------------------------------------------|
| 6-09-411-021-0000 | 222 N LA CROSSE AVE | Owned by City - | RT-4 | 28 AUSTIN | Unverified - | - |
| 6-13-315-048-0000 | 820 S CALIFORNIA AVE | Owned by City - | B3-2 | 28 EAST GARFIELD PARK | Partially Verified | 7/31/1978 - |
| 6-13-129-030-0000 6-09-317-010-0000 | 3140 W HARRISON ST | Owned by City - | B3-3 | 28 EAST GARFIELD PARK 28 AUSTIN | Partially Verified | 6/30/1971 - |
| 5-15-215-032-0000 | 127 N LONG AVE 4038 W JACKSON BLVD | Owned by City - Owned by City - | RS-3 RT-4 | 28 WEST GARFIELD PARK | Unverified - Unverified - | - |
| 5-13-129-041-0000 | 3110 W HARRISON ST | Owned by City - | B3-3 | 28 EAST GARFIELD PARK | Partially Verified | 6/30/1971 - |
| -13-400-028-0000 | 2705 W HARRISON ST | Owned by City - | M1-2 | 28 EAST GARFIELD PARK | Partially Verified | 11/14/1989 - |
| 5-15-200-009-0000 | 4329 W MADISON ST | Owned by City - | B3-2 | 28 WEST GARFIELD PARK | Unverified - | |
| -15-110-025-0000 | 4500 W ADAMS ST | Owned by City - | RT-4 | 28 WEST GARFIELD PARK | Unverified - | - |
| -15-216-020-0000 | 4303 W JACKSON BLVD | Owned by City - | RT-4 | 28 WEST GARFIELD PARK | Unverified - | - |
| -14-106-004-0000 | 3947 W ADAMS ST | Owned by City - | RM-5 | 28 WEST GARFIELD PARK | Partially Verified | 4/20/1976 - |
| -13-404-028-0000 | 2736 W LEXINGTON ST | Owned by City - | RT-4 | 28 EAST GARFIELD PARK | Partially Verified | 2/26/1973 - |
| -14-120-009-0000 | 3611 W FIFTH AVE | Owned by City - | RS-3 | 28 EAST GARFIELD PARK | Unverified - | |
| -13-315-043-0000 | 808 S CALIFORNIA AVE | Owned by City - | B3-2 | 28 EAST GARFIELD PARK | Partially Verified | 7/30/1979 - |
| -13-408-010-0000 -13-114-007-0000 | 2745 W LEXINGTON ST 3051 W FIFTH AVE | Owned by City - Owned by City - | RT-4 C1-2 | 28 EAST GARFIELD PARK 28 EAST GARFIELD PARK | Partially Verified Partially Verified | 7/21/1980 - 11/9/1989 - |
| -14-228-021-0000 | 3260 W CONGRESS PKWY | Owned by City - | RM-5 | 28 EAST GARFIELD PARK | Partially Verified | 1/6/1990 - |
| -10-326-041-0000 | 4500 W WASHINGTON BLVD | Owned by City - | RT-4 | 28 WEST GARFIELD PARK | Partially Verified - | 1/0/1550 |
| -14-106-010-0000 | 3955 W ADAMS ST | Owned by City - | B3-2 | 28 WEST GARFIELD PARK | Partially Verified | 6/7/1979 - |
| -13-101-005-0000 | 3029 W MADISON ST | Owned by City - | B3-3 | 28 EAST GARFIELD PARK | Unverified - | - |
| -15-210-006-0000 | 4143 W WILCOX ST | Owned by City - | RT-4 | 28 WEST GARFIELD PARK | Unverified - | = |
| -15-219-023-0000 | 4052 W GLADYS AVE | Owned by City - | RT-4 | 28 WEST GARFIELD PARK | Partially Verified | 12/2/1974 - |
| -14-227-031-0000 | 3340 W CONGRESS PKWY | Owned by City - | RM-5 | 28 EAST GARFIELD PARK | Unverified - | - |
| -15-210-001-0000 | 4159 W WILCOX ST | Owned by City - | RT-4 | 28 WEST GARFIELD PARK | Unverified - | |
| -15-101-034-0000 | 4657 W MADISON ST | Owned by City - | B1-2 | 28 AUSTIN | Partially Verified | 5/24/1972 - |
| -13-129-049-0000 | 3150 W HARRISON ST | Owned by City - | C1-3 | 28 EAST GARFIELD PARK | Partially Verified | 6/30/1971 - |
| 15-207-023-0000 | 4001 W MONROE ST | Owned by City - | B3-2 | 28 WEST GARFIELD PARK 28 EAST GARFIELD PARK | Unverified - | 2/1/1072 |
| 13-113-028-0000 10-103-022-0000 | 210 S ALBANY AVE 4605 W SUPERIOR ST | Owned by City - Owned by City - | RT-4 M1-1 | 28 EAST GARFIELD PARK 28 AUSTIN | Partially Verified Unverified - | 3/1/1973 - |
| -10-103-022-0000 | 218 N KOLIN AVE | Owned by City - | RT-4 | 28 WEST GARFIELD PARK | Unverified - | - |
| -13-217-037-0000 | 2608 W GLADYS AVE | Owned by City - | M1-3 | 28 EAST GARFIELD PARK | Partially Verified | 6/25/1973 - |
| 09-408-018-0000 | 205 N LECLAIRE AVE | Owned by City - | RS-3 | 28 AUSTIN | Partially Verified - | -, -, |
| 15-128-015-0000 | 4522 W CONGRESS PKWY | Owned by City - | RT-4 | 28 WEST GARFIELD PARK | Unverified - | - |
| -13-129-028-0000 | 3146 W HARRISON ST | Owned by City - | B3-3 | 28 EAST GARFIELD PARK | Partially Verified | 6/30/1971 - |
| -15-223-006-0000 | 4043 W GLADYS AVE | Owned by City - | RT-4 | 28 WEST GARFIELD PARK | Unverified - | - |
| -13-107-043-0000 | 3120 W FIFTH AVE | Owned by City - | C1-3 | 28 EAST GARFIELD PARK | Partially Verified | 4/15/1976 - |
| -09-315-022-0000 | 148 N LOTUS AVE | Owned by City - | RS-3 | 28 AUSTIN | Unverified - | |
| -13-120-032-0000 | 3024 W VAN BUREN ST | Owned by City - | C1-3 | 28 EAST GARFIELD PARK | Partially Verified | 5/2/1978 - |
| -13-102-025-0000 | 16 S SACRAMENTO BLVD | Owned by City - | RT-4 | 28 EAST GARFIELD PARK | Partially Verified | 11/9/1989 - |
| -13-309-037-0000 -13-315-042-0000 | 3026 W POLK ST 804 S CALIFORNIA AVE | Owned by City - Owned by City - | RT-4 B3-2 | 28 EAST GARFIELD PARK 28 EAST GARFIELD PARK | Partially Verified Partially Verified | 10/17/1973 - 8/16/1972 - |
| -13-315-042-0000 -13-327-036-0000 | 3020 W ROOSEVELT RD | Owned by City - | C1-3 | 28 NORTH LAWNDALE | Partially Verified | 10/4/1972 - |
| 24-209-025-0000 | 1343 S TALMAN AVE | Owned by City - | RT-4 | 28 NORTH LAWNDALE | Partially Verified - | 10/4/15/2 - |
| 15-226-015-0000 | 4121 W VAN BUREN ST | Owned by City - | RT-4 | 28 WEST GARFIELD PARK | Partially Verified | 1/21/1970 - |
| -15-109-002-0000 | 217 S KILPATRICK AVE | Owned by City - | RS-3 | 28 AUSTIN | Partially Verified | 9/17/1986 - |
| 10-103-017-0000 | 4613 W SUPERIOR ST | Owned by City - | M1-1 | 28 AUSTIN | Unverified - | |
| -15-218-038-0000 | 4116 W GLADYS AVE | Owned by City - | RT-4 | 28 WEST GARFIELD PARK | Partially Verified | 7/9/2018 - |
| -15-206-040-0000 | 4114 W WILCOX ST | Owned by City - | RT-4 | 28 WEST GARFIELD PARK | Partially Verified | 10/11/1982 - |
| -24-205-045-0000 | 2427 W WASHBURNE AVE | Owned by City - | PMD 7 | 28 NEAR WEST SIDE | Partially Verified - | - |
| -13-315-001-0000 | 2859 W POLK ST | Owned by City - | RT-4 | 28 EAST GARFIELD PARK | Partially Verified | 1/20/1982 - |
| -15-131-018-0000 | 510 S KILBOURN AVE | Owned by City - | RT-4 | 28 WEST GARFIELD PARK | Partially Verified | 3/19/1987 - |
| 15-120-012-0000 | 4429 W JACKSON BLVD | Owned by City - | RT-4 | 28 WEST GARFIELD PARK | Partially Verified | 9/13/1979 - |
| -14-216-008-0000 | 3550 W VAN BUREN ST | Owned by City - | B3-3 | 28 EAST GARFIELD PARK | Partially Verified | 10/25/1979 - |
| -15-205-001-0000 -14-110-020-0000 | 4259 W MONROE ST 347 S PULASKI RD | Owned by City - Owned by City - | RT-4 B3-2 | 28 WEST GARFIELD PARK 28 WEST GARFIELD PARK | Partially Verified Unverified - | 1/20/1982 - |
| -15-216-035-0000 | 4324 W GLADYS AVE | Owned by City - | RT-4 | 28 WEST GARFIELD PARK | Partially Verified | 9/26/1973 - |
| -14-215-009-0000 | 3425 W FIFTH AVE | Owned by City - | B3-3 | 28 EAST GARFIELD PARK | Partially Verified | 6/4/1997 - |
| 13-408-013-0000 | 2737 W LEXINGTON ST | Owned by City - | RT-4 | 28 EAST GARFIELD PARK | Partially Verified | 3/9/1982 - |
| -15-219-031-0000 | 4032 W GLADYS AVE | Owned by City - | RT-4 | 28 WEST GARFIELD PARK | Partially Verified | 8/16/1969 - |
| -10-102-002-0000 | 721 N CICERO AVE | Owned by City - | C1-1 | 28 AUSTIN | Unverified - | - |
| 13-102-028-0000 | 22 S SACRAMENTO BLVD | Owned by City - | RT-4 | 28 EAST GARFIELD PARK | Partially Verified | 9/6/1968 - |
| -09-313-002-0000 | 229 N LATROBE AVE | Owned by City - | RS-3 | 28 AUSTIN | Unverified - | - |
| -13-129-027-0000 | 3148 W HARRISON ST | Owned by City - | B3-3 | 28 EAST GARFIELD PARK | Partially Verified | 6/30/1971 - |
| -16-211-021-0000 | 236 S CICERO AVE | Owned by City - | B3-2 | 28 AUSTIN | Unverified - | - |
| 13-305-023-0000 | 716 S SACRAMENTO BLVD | Owned by City - | RT-4 | 28 EAST GARFIELD PARK | Partially Verified | 1/29/1975 - |
| 13-302-028-0000 | 2922 W FLOURNOY ST | Owned by City - | RT-4 | 28 EAST GARFIELD PARK | Partially Verified | 7/27/1973 - |
| 13-107-019-0000 10-422-020-0000 | 3127 W MONROE ST 4312 W MADISON ST | Owned by City - Owned by City - | RM-5 B3-2 | 28 EAST GARFIELD PARK 28 WEST GARFIELD PARK | Partially Verified Unverified - | 10/24/1972 - |
| 10-422-020-0000 20-100-011-0000 | 1523 W ROOSEVELT RD | Owned by City - Owned by City - | B3-2 PD 896 | 28 WEST GARFIELD PARK 28 NEAR WEST SIDE | Partially Verified - | - |
| 13-323-026-0000 | 2840 W FILLMORE ST | Owned by City - | PD 896 RT-4 | 28 NORTH LAWNDALE | Partially Verified - | - |
| 13-129-031-0000 | 3138 W HARRISON ST | Owned by City - | B3-3 | 28 EAST GARFIELD PARK | Partially Verified | 6/30/1971 - |
| 16-205-024-0000 | 4835 W MONROE ST | Owned by City - | RS-3 | 28 AUSTIN | Unverified - | |
| 10-310-014-0000 | 4516 W FULTON ST | Owned by City - | M1-2 | 28 WEST GARFIELD PARK | Unverified - | = |
| 15-131-028-0000 | 4514 W HARRISON ST | Owned by City - | M1-2 | 28 WEST GARFIELD PARK | Partially Verified | 3/10/1978 - |
| 14-107-014-0000 | 3854 W JACKSON BLVD | Owned by City - | RM-5 | 28 WEST GARFIELD PARK | Partially Verified | 11/9/1989 - |
| 13-224-028-0000 | 2642 W VAN BUREN ST | Owned by City - | M1-3 | 28 EAST GARFIELD PARK | Partially Verified | 4/9/1975 - |
| 15-220-015-0000 | 4319 W GLADYS AVE | Owned by City - | RT-4 | 28 WEST GARFIELD PARK | Unverified - | = |
| 13-306-026-0000 | 2913 W FLOURNOY ST | Owned by City - | RT-4 | 28 EAST GARFIELD PARK | Partially Verified | 3/1/1973 - |
| 15-219-015-0000 | 4019 W JACKSON BLVD | Owned by City - | RT-4 | 28 WEST GARFIELD PARK | Partially Verified | 4/27/1975 - |
| 15-100-019-0000 10-102-031-0000 | 4752 W MONROE ST 4714 W HURON ST | Owned by City - Owned by City - | B3-2 RS-3 | 28 AUSTIN 28 AUSTIN | Partially Verified Unverified - | 4/22/2002 - |
| 13-107-048-0000 | 3108 W FIFTH AVE | Owned by City - | KS-3 C1-3 | 28 EAST GARFIELD PARK | Partially Verified | 2/17/1970 - |
| 10-310-016-0000 | 4510 W FULTON ST | Owned by City - | RT-4 | 28 WEST GARFIELD PARK | Partially Verified - | |
| 15-225-005-0000 | 4249 W VAN BUREN ST | Owned by City - | RT-4 | 28 WEST GARFIELD PARK | Unverified - | - |
| 13-307-010-0000 | 2835 W FLOURNOY ST | Owned by City - | RT-4 | 28 EAST GARFIELD PARK | Partially Verified | 9/13/1977 - |
| 13-101-024-0000 | 18 S WHIPPLE ST | Owned by City - | RT-4 | 28 EAST GARFIELD PARK | Partially Verified | 3/6/1986 - |
| 13-101-016-0000 | 33 S ALBANY AVE | Owned by City - | RT-4 | 28 EAST GARFIELD PARK | Partially Verified | 7/14/1975 - |
| 13-306-027-0000 | 2911 W FLOURNOY ST | Owned by City - | RT-4 | 28 EAST GARFIELD PARK | Partially Verified | 6/11/1980 - |
| 20-108-005-0000 | 1311 S ASHLAND AVE | Owned by City - | PD 896 | 28 NEAR WEST SIDE | Partially Verified - | |
| 15-206-007-0000 | 4143 W MONROE ST | Owned by City - | RT-4 | 28 WEST GARFIELD PARK | Partially Verified | 6/7/1976 - |
| 13-306-024-0000 | 2929 W FLOURNOY ST | Owned by City - | RT-4 | 28 EAST GARFIELD PARK | Partially Verified | 1/27/1976 - |
| 10-102-015-0000 | 4721 W SUPERIOR ST | Owned by City - | RS-3 | 28 AUSTIN | Unverified - | - |
| | 1326 S HEATH AVE | Owned by City - | RS-3 RT-4 | 28 NEAR WEST SIDE | Partially Verified - | - 3/18/1981 - |
| 19-109-026-0000 | 4055 W MONROE ST | Owned by City - Owned by City - | R1-4 B3-2 | 28 WEST GARFIELD PARK 28 EAST GARFIELD PARK | Partially Verified Partially Verified | 3/18/1981 - 7/21/1980 - |
| 19-109-026-0000 15-207-001-0000 | | | B3-2 RT-4 | 28 WEST GARFIELD PARK | Partially Verified | 7/21/1980 - 8/22/1977 - |
| -19-109-026-0000 -15-207-001-0000 -13-315-047-0000 | 818 S CALIFORNIA AVE 4102 W WILCOX ST | Owned by City | | | rardany vermeu | 0/22/13// |
| .19-109-026-0000 .15-207-001-0000 .13-315-047-0000 .15-206-045-0000 | 4102 W WILCOX ST | Owned by City - Owned by City - | | | Partially Verified | 6/7/1076 - |
| 19-109-026-0000 15-207-001-0000 13-315-047-0000 15-206-045-0000 13-326-012-0000 | 4102 W WILCOX ST 1131 S ALBANY AVE | Owned by City - | RT-4 | 28 NORTH LAWNDALE | Partially Verified Partially Verified | 6/7/1976 - 7/31/1978 - |
| 19-109-026-0000 15-207-001-0000 13-315-047-0000 | 4102 W WILCOX ST | | | | Partially Verified Partially Verified Partially Verified | 6/7/1976 - 7/31/1978 - 11/14/1989 - |

| 16-15-222-035-0000 | 4126 W VAN BUREN ST | Owned by City - | RT-4 | 28 WEST GARFIELD PARK | Partially Verified | 6/30/1972 - |
|---------------------------------------------------------------------------------------------------------------------------------------------------------------------------------------------------------------------------------------------------------------------------------------------------------------------------------------------------------------------------------------------------------------------------------------------------------------------------------------------------------------------------------------------------------------------------------------------------------------------------------------------------------------------------|---------------------------------------------------------------------------------------------------------------------------------------------------------------------------------------------------------------------------------------------------------------------------------------------------------------------------------------------------------------------------------------------------------------------------------------------------------------------------------------------------------------------------------------------------------------------------------------------------------------------------------------------------------------------|-----------------------------------------------------------------------------------------------------------------------------------------------------------------------------------------------------------------------------------------------------------------------------------------------------------------------------------------------------------------------------------------------------------------------------------------------------------------------------------------------------------------------------------------------------------------------------------------------------------------------------------------------------------------------------------------------------------------------------------------------------------------------------------------------------------------------------------------------------------------------------------------------------|-----------------------------------------------------------------------------------------------------------------------------------------------------------------------------------------------------------------------------------------------------------------------------------------|--------------------------------------------------------------------------------------------------------------------------------------------------------------------------------------------------------------------------------------------------------------------------------------------------------------------------------------------------------------------------------------------------------------------------------------------------------------------------------------------------------------------------------------------------------------------------------------------------------------------------------------------------------------------------------------------------------------------------------------------------------------------------------------------------------------------------------------------------------------------------------------------------------------------------------------------------------------------------------------------------------------------------------------------------------------------------------------------------------------------------------------------------------------------------------------------------------------------------------------------------------------------------------------------------------------------------------------------------------------------------------------------------------------------------------------------------------------------------------------------------------------------------------------------------------------------------------------------------------------------------------------------------------------------------------------------------------------------------------------------------------------------------------------------------------------------------------------------------------------------------------------------------------------------------------------------------------------------------------------------------------------------------------------------------------------------------------------------------------------------------------|-------------------------------------------------------------------------------------------------------------------------------------------------------------------------------------------------------------------------------------------------------------------------------------------------------------------------------------------------------------------------------------------------------------------------------------------------------------------------------------------------------------------------------------------------------------------------------------------------------------------------------------------------------------------------------------------------------------------------------------------------------------------------------------------------------------------------------------|--------------------------------------------------------------------------------------------------------------------------------------------------------------------------------|
| 16-14-216-017-0000 | 3511 W FIFTH AVE | Owned by City - | B3-3 | 28 EAST GARFIELD PARK | Partially Verified | 4/12/1976 - |
| 16-13-307-041-0000 | 2816 W LEXINGTON ST | Owned by City - | RT-4 | 28 EAST GARFIELD PARK | Partially Verified | 9/5/1979 - |
| 16-14-106-013-0000 | 3950 W JACKSON BLVD | Owned by City - | RM-5 | 28 WEST GARFIELD PARK | Partially Verified | 2/1/1982 - |
| 16-13-114-023-0000 | 130 S WHIPPLE ST | Owned by City - | RT-4 | 28 EAST GARFIELD PARK | Partially Verified | 9/26/1969 - |
| 16-13-330-023-0000 | 2848 W ROOSEVELT RD | Owned by City - | C1-3 | 28 NORTH LAWNDALE | Partially Verified | 10/14/1986 - |
| 16-14-110-002-0000 | 3949 W GLADYS AVE | Owned by City - | RM-5 | 28 WEST GARFIELD PARK | Partially Verified | 7/27/1973 - |
| 16-10-412-018-0000 | 216 N KOLIN AVE | Owned by City - | RT-4 | 28 WEST GARFIELD PARK | Unverified - | - |
| 16-15-111-024-0000 | 4456 W ADAMS ST | Owned by City - | RT-4 | 28 WEST GARFIELD PARK | Partially Verified | 6/30/1976 - |
| 16-10-330-007-0000 | 4533 W WASHINGTON BLVD | Owned by City - | RT-4 | 28 WEST GARFIELD PARK | Partially Verified - | - |
| 16-09-229-036-0000 | 444 N CICERO AVE | Owned by City - | C1-1 | 28 AUSTIN | Unverified - | - |
| 16-15-222-004-0000 | 4149 W GLADYS AVE | Owned by City - | RT-4 | 28 WEST GARFIELD PARK | Partially Verified | 9/20/1973 - |
| 16-10-316-016-0000 | 4501 W FULTON ST | Owned by City - | M1-2 | 28 WEST GARFIELD PARK | Unverified - | - |
| 16-15-223-016-0000 | 4019 W GLADYS AVE | Owned by City - | RT-4 | 28 WEST GARFIELD PARK | Partially Verified | 5/27/1975 - |
| 16-15-207-005-0000 | 4045 W MONROE ST | Owned by City - | RT-4 | 28 WEST GARFIELD PARK | Unverified - | - |
| 16-13-129-026-0000 | 3150 W HARRISON ST | Owned by City - | C1-3 | 28 EAST GARFIELD PARK | Partially Verified | 6/30/1971 - |
| 16-14-201-001-0000 | 3453 W MADISON ST | Owned by City - | C1-3 | 28 EAST GARFIELD PARK | Partially Verified | 8/28/1972 - |
| 16-10-315-002-0000 | 4654 W MAYPOLE AVE | Owned by City - | M1-2 | 28 AUSTIN | Unverified - | -,, |
| 16-24-209-024-0000 | 1341 S TALMAN AVE | Owned by City - | RT-4 | 28 NORTH LAWNDALE | Partially Verified - | _ |
| 16-15-127-009-0000 | 410 S KOLMAR AVE | Owned by City - | M1-2 | 28 AUSTIN | Partially Verified | 9/2/1986 - |
| | | | C1-3 | 28 EAST GARFIELD PARK | | |
| 16-13-107-057-0000 | 3068 W FIFTH AVE 4258 W VAN BUREN ST | Owned by City - Owned by City - | RT-4 | 28 WEST GARFIELD PARK | Partially Verified Unverified - | 4/10/1975 - |
| 16-15-221-022-0000 | | | | | | 6/20/4074 |
| 16-13-129-032-0000 | 3134 W HARRISON ST | Owned by City - | B3-3 | 28 EAST GARFIELD PARK | Partially Verified | 6/30/1971 - |
| 16-10-301-005-0000 | 4746 W LAKE ST | Owned by City - | PMD 9 | 28 AUSTIN | Partially Verified - | |
| 16-13-107-041-0000 | 3124 W FIFTH AVE | Owned by City - | C1-3 | 28 EAST GARFIELD PARK | Partially Verified | 8/23/1977 - |
| 16-15-210-004-0000 | 4151 W WILCOX ST | Owned by City - | RT-4 | 28 WEST GARFIELD PARK | Unverified - | - |
| 16-15-223-040-0000 | 4010 W VAN BUREN ST | Owned by City - | RT-4 | 28 WEST GARFIELD PARK | Partially Verified | 6/12/1975 - |
| 16-10-408-013-0000 | 4350 W MAYPOLE AVE | Owned by City - | RT-4 | 28 WEST GARFIELD PARK | Unverified - | - |
| 16-15-224-027-0000 | 4342 W CONGRESS PKWY | Owned by City - | RT-4 | 28 WEST GARFIELD PARK | Unverified - | - |
| 16-15-218-034-0000 | 4124 W GLADYS AVE | Owned by City - | RT-4 | 28 WEST GARFIELD PARK | Partially Verified | 10/12/1982 - |
| 16-13-327-011-0000 | 1127 S WHIPPLE ST | Owned by City - | RT-4 | 28 NORTH LAWNDALE | Partially Verified | 10/22/1974 - |
| 16-15-223-005-0000 | 4047 W GLADYS AVE | Owned by City - | RT-4 | 28 WEST GARFIELD PARK | Unverified - | - |
| 16-15-227-016-0000 | 4021 W VAN BUREN ST | Owned by City - | RT-4 | 28 WEST GARFIELD PARK | Partially Verified | 5/26/1977 - |
| 16-15-222-047-0000 | 4158 W VAN BUREN ST | Owned by City - | RT-4 | 28 WEST GARFIELD PARK | Partially Verified | 11/9/1989 - |
| 16-13-326-025-0000 | 1120 S WHIPPLE ST | Owned by City - | RT-4 | 28 NORTH LAWNDALE | Partially Verified | 3/1/1973 - |
| 16-15-218-009-0000 | 4135 W JACKSON BLVD | Owned by City - | RT-4 | 28 WEST GARFIELD PARK | Partially Verified | 7/30/1979 - |
| 16-14-219-009-0000 | 319 S HOMAN AVE | Owned by City - | RM-5 | 28 EAST GARFIELD PARK | Partially Verified | 9/27/1971 - |
| 16-14-105-002-0000 | 3849 W WILCOX ST | Owned by City - | RM-5 | 28 WEST GARFIELD PARK | Partially Verified | 9/13/1979 - |
| | | | | | , | |
| 16-13-302-013-0000 | 2919 W HARRISON ST | Owned by City - | C1-2 | 28 EAST GARFIELD PARK | Partially Verified | 5/21/1985 - |
| 16-24-209-021-0000 | 1337 S TALMAN AVE | Owned by City - | RT-4 | 28 NORTH LAWNDALE | Partially Verified - | - |
| 16-14-112-005-0000 | 3941 W VAN BUREN ST | Owned by City - | RM-5 | 28 WEST GARFIELD PARK | Unverified - | - |
| 16-10-106-012-0000 | 4729 W ERIE ST | Owned by City - | RS-3 | 28 AUSTIN | Unverified - | - |
| 16-15-219-010-0000 | 4031 W JACKSON BLVD | Owned by City - | RT-4 | 28 WEST GARFIELD PARK | Unverified - | - |
| 16-13-113-011-0000 | 3101 W FIFTH AVE | Owned by City - | C1-3 | 28 EAST GARFIELD PARK | Partially Verified | 10/27/1976 - |
| 16-13-326-031-0000 | 1136 S WHIPPLE ST | Owned by City - | RT-4 | 28 NORTH LAWNDALE | Partially Verified | 3/1/1973 - |
| 16-13-112-026-0000 | 3142 W JACKSON BLVD | Owned by City - | RM-5 | 28 EAST GARFIELD PARK | Partially Verified | 7/21/1980 - |
| 16-15-100-017-0000 | 27 S CICERO AVE | Owned by City - | B3-2 | 28 AUSTIN | Partially Verified | 3/15/1991 - |
| 16-10-323-023-0000 | 218 N KOSTNER AVE | Owned by City - | RT-4 | 28 WEST GARFIELD PARK | Partially Verified - | - |
| 16-13-408-009-0000 | 755 S CALIFORNIA AVE | Owned by City - | B3-2 | 28 EAST GARFIELD PARK | Partially Verified | 10/22/1973 - |
| 16-10-102-012-0000 | 4729 W SUPERIOR ST | Owned by City - | RS-3 | 28 AUSTIN | Unverified - | -, , |
| 16-14-106-024-0000 | 3920 W JACKSON BLVD | Owned by City - | RM-5 | 28 WEST GARFIELD PARK | Partially Verified | 9/29/1981 - |
| 17-19-109-012-0000 | 1327 S CLAREMONT AVE | Owned by City - | RS-3 | 28 NEAR WEST SIDE | Partially Verified - | 3/23/1301 |
| 16-09-323-034-0000 | 5248 W MADISON ST | Owned by City - | B3-2 | 28 AUSTIN | Partially Verified - | |
| | | | RS-3 | | | - |
| 16-10-106-014-0000 | 4723 W ERIE ST | | | 28 AUSTIN | Unverified - | |
| 16-14-105-025-0000 | 3824 W ADAMS ST | Owned by City - | RM-5 | 28 WEST GARFIELD PARK | Partially Verified | 11/9/1990 - |
| 16-14-200-011-0000 | 3517 W MADISON ST | Owned by City - | B3-3 | 28 EAST GARFIELD PARK | Unverified - | |
| 16-14-216-029-0000 | 3524 W VAN BUREN ST | Owned by City - | RM-5 | 28 EAST GARFIELD PARK | Partially Verified | 7/11/1979 - |
| 16-15-220-032-0000 | 4330 W VAN BUREN ST | Owned by City - | RT-4 | 28 WEST GARFIELD PARK | Unverified - | - |
| 16-13-129-034-0000 | 3130 W HARRISON ST | Owned by City - | B3-3 | 28 EAST GARFIELD PARK | Partially Verified | 6/30/1971 - |
| 16-15-205-046-0000 | 4201 W MONROE ST | Owned by City - | RT-4 | 28 WEST GARFIELD PARK | Unverified - | - |
| 16-13-327-001-0000 | 1101 S WHIPPLE ST | Owned by City - | RT-4 | 28 NORTH LAWNDALE | Partially Verified | 4/1/1969 - |
| 16-15-106-024-0000 | 4538 W WILCOX ST | Owned by City - | M1-2 | 28 WEST GARFIELD PARK | Unverified - | - |
| 16-09-403-004-0000 | 333 N LARAMIE AVE | Owned by City - | C1-3 | 28 AUSTIN | Unverified - | - |
| 16-09-424-003-0000 | 4849 W WEST END AVE | Owned by City - | RT-4 | 28 AUSTIN | Unverified - | - |
| 16-13-311-044-0000 | 758 S CALIFORNIA AVE | Owned by City - | B3-2 | 28 EAST GARFIELD PARK | Partially Verified | 7/27/1973 - |
| 16-13-107-015-0000 | 3135 W MONROE ST | Owned by City - | RM-5 | 28 EAST GARFIELD PARK | Partially Verified | 2/28/1978 - |
| 16-14-216-013-0000 | 3525 W FIFTH AVE | Owned by City - | B3-3 | 28 EAST GARFIELD PARK | Partially Verified | 4/29/1969 - |
| 16-15-218-035-0000 | 4122 W GLADYS AVE | Owned by City - | RT-4 | 28 WEST GARFIELD PARK | Partially Verified | 3/24/1982 - |
| 16-13-306-017-0000 | 2941 W FLOURNOY ST | Owned by City - | RT-4 | LO WEST GAMMIELD TANK | Partially Verified | 9/16/1987 - |
| 16-13-107-056-0000 | 3070 W FIFTH AVE | , , | | 28 EAST GARFIELD DARK | | |
| | | | C1 2 | 28 EAST GARFIELD PARK | | |
| | | Owned by City - | C1-3 RT-4 | 28 EAST GARFIELD PARK | Partially Verified | 4/10/1975 - |
| 16-15-206-006-0000 | 4145 W MONROE ST | Owned by City - | RT-4 | 28 EAST GARFIELD PARK 28 WEST GARFIELD PARK | Partially Verified Partially Verified | 4/10/1975 - 1/9/1987 - |
| 16-15-217-014-0000 | 4145 W MONROE ST 4223 W JACKSON BLVD | Owned by City - Owned by City - | RT-4 RT-4 | 28 EAST GARFIELD PARK 28 WEST GARFIELD PARK 28 WEST GARFIELD PARK | Partially Verified Partially Verified Partially Verified | 4/10/1975 - 1/9/1987 - 12/29/1975 - |
| 16-15-217-014-0000 16-15-214-013-0000 | 4145 W MONROE ST 4223 W JACKSON BLVD 4127 W ADAMS ST | Owned by City - Owned by City - Owned by City - | RT-4 RT-4 RT-4 | 28 EAST GARFIELD PARK 28 WEST GARFIELD PARK 28 WEST GARFIELD PARK 28 WEST GARFIELD PARK | Partially Verified Partially Verified Partially Verified Partially Verified | 4/10/1975 - 1/9/1987 - 12/29/1975 - 1/20/1977 - |
| 16-15-217-014-0000 16-15-214-013-0000 16-13-404-026-0000 | 4145 W MONROE ST 4223 W JACKSON BLVD 4127 W ADAMS ST 2740 W LEXINGTON ST | Owned by City - Owned by City - Owned by City - Owned by City - | RT-4 RT-4 RT-4 RT-4 | 28 EAST GARFIELD PARK 28 WEST GARFIELD PARK 28 WEST GARFIELD PARK 28 WEST GARFIELD PARK 28 EAST GARFIELD PARK | Partially Verified Partially Verified Partially Verified Partially Verified Partially Verified Partially Verified | 4/10/1975 - 1/9/1987 - 12/29/1975 - |
| 16-15-217-014-0000 16-15-214-013-0000 16-13-404-026-0000 16-15-218-010-0000 | 4145 W MONROE ST 4223 W JACKSON BLVD 4127 W ADAMS ST 2740 W LEXINGTON ST 4131 W JACKSON BLVD | Owned by City - | RT-4 RT-4 RT-4 RT-4 RT-4 | 28 EAST GARFIELD PARK 28 WEST GARFIELD PARK 28 WEST GARFIELD PARK 28 WEST GARFIELD PARK 28 EAST GARFIELD PARK 28 WEST GARFIELD PARK | Partially Verified Partially Verified Partially Verified Partially Verified Partially Verified Unverified | 4/10/1975 - 1/9/1987 - 12/29/1975 - 1/20/1977 - 5/18/1972 - |
| 16-15-217-014-0000 16-15-214-013-0000 16-13-404-026-0000 16-15-218-010-0000 16-13-129-037-0000 | 4145 W MONROE ST 4223 W JACKSON BLVD 4127 W ADAMS ST 2740 W LEXINGTON ST 4131 W JACKSON BLVD 3122 W HARRISON ST | Owned by City - | RT-4 RT-4 RT-4 RT-4 RT-4 B3-3 | 28 EAST GARFIELD PARK 28 WEST GARFIELD PARK 28 WEST GARFIELD PARK 28 WEST GARFIELD PARK 28 EAST GARFIELD PARK 28 WEST GARFIELD PARK 28 EAST GARFIELD PARK 28 EAST GARFIELD PARK | Partially Verified Partially Verified Partially Verified Partially Verified Partially Verified Unverified Partially Verified | 4/10/1975 - 1/9/1987 - 12/29/1975 - 1/20/1977 - |
| 16-15-217-014-0000 16-15-214-013-0000 16-13-404-026-0000 16-15-218-010-0000 16-13-129-037-0000 16-15-107-043-0000 | 4145 W MONROE ST 4223 W JACKSON BLVD 4127 W ADAMS ST 2740 W LEXINGTON ST 4131 W JACKSON BLVD 3122 W HARRISON ST 4406 W WILCOX ST | Owned by City - | RT-4 RT-4 RT-4 RT-4 RT-4 B3-3 RT-4 | 28 EAST GARFIELD PARK 28 WEST GARFIELD PARK 28 WEST GARFIELD PARK 28 WEST GARFIELD PARK 28 EAST GARFIELD PARK 28 WEST GARFIELD PARK 28 EAST GARFIELD PARK 28 EAST GARFIELD PARK 28 WEST GARFIELD PARK | Partially Verified Partially Verified Partially Verified Partially Verified Partially Verified Unverified - Partially Verified Unverified - Unverified | 4/10/1975 - 1/9/1987 - 12/29/1975 - 1/20/1977 - 5/18/1972 - |
| 16-15-217-014-0000 16-15-214-013-0000 16-13-404-026-0000 16-15-218-010-0000 16-13-129-037-0000 16-13-129-037-0000 16-15-25-025-0000 | 4145 W MONROE ST 4223 W JACKSON BLVD 4127 W ADAMS ST 2740 W LEXINGTON ST 4131 W JACKSON BLVD 3122 W HARRISON ST 4406 W WILCOX ST 4258 W CONGRESS PKWY | Owned by City - | RT-4 RT-4 RT-4 RT-4 RT-4 B3-3 RT-4 RT-4 | 28 EAST GARFIELD PARK 28 WEST GARFIELD PARK 28 WEST GARFIELD PARK 28 WEST GARFIELD PARK 28 EAST GARFIELD PARK 28 WEST GARFIELD PARK 28 EAST GARFIELD PARK 28 WEST GARFIELD PARK 28 WEST GARFIELD PARK 28 WEST GARFIELD PARK | Partially Verified Partially Verified Partially Verified Partially Verified Partially Verified Unverified Partially Verified Unverified Unverified Unverified Unverified Unverified - | 4/10/1975 - 1/9/1987 - 12/29/1975 - 1/20/1977 - 5/18/1972 - |
| 16-15-217-014-0000 16-15-214-013-0000 16-13-404-026-0000 16-15-218-010-0000 16-13-129-037-0000 16-15-107-043-0000 | 4145 W MONROE ST 4223 W JACKSON BLVD 4127 W ADAMS ST 2740 W LEXINGTON ST 4131 W JACKSON BLVD 3122 W HARRISON ST 4406 W WILCOX ST | Owned by City - | RT-4 RT-4 RT-4 RT-4 RT-4 B3-3 RT-4 | 28 EAST GARFIELD PARK 28 WEST GARFIELD PARK 28 WEST GARFIELD PARK 28 WEST GARFIELD PARK 28 EAST GARFIELD PARK 28 WEST GARFIELD PARK 28 EAST GARFIELD PARK 28 EAST GARFIELD PARK 28 WEST GARFIELD PARK | Partially Verified Partially Verified Partially Verified Partially Verified Partially Verified Unverified - Partially Verified Unverified - Unverified | 4/10/1975 - 1/9/1987 - 12/29/1975 - 1/20/1977 - 5/18/1972 - |
| 16-15-217-014-0000 16-15-214-013-0000 16-13-404-026-0000 16-15-218-010-0000 16-13-129-037-0000 16-13-129-037-0000 16-15-25-025-0000 | 4145 W MONROE ST 4223 W JACKSON BLVD 4127 W ADAMS ST 2740 W LEXINGTON ST 4131 W JACKSON BLVD 3122 W HARRISON ST 4406 W WILCOX ST 4258 W CONGRESS PKWY | Owned by City | RT-4 RT-4 RT-4 RT-4 RT-4 B3-3 RT-4 RT-4 | 28 EAST GARFIELD PARK 28 WEST GARFIELD PARK 28 WEST GARFIELD PARK 28 WEST GARFIELD PARK 28 EAST GARFIELD PARK 28 WEST GARFIELD PARK 28 EAST GARFIELD PARK 28 WEST GARFIELD PARK 28 WEST GARFIELD PARK 28 WEST GARFIELD PARK | Partially Verified Partially Verified Partially Verified Partially Verified Partially Verified Unverified Partially Verified Unverified Unverified Unverified Unverified Unverified - | 4/10/1975 - 1/9/1987 - 12/29/1975 - 1/20/1977 - 5/18/1972 - |
| 16-15-217-014-0000 16-15-214-013-0000 16-13-404-026-0000 16-13-129-037-0000 16-13-129-037-0000 16-15-107-043-0000 16-15-225-025-0000 16-09-313-003-0000 | 4145 W MONROE ST 4223 W JACKSON BLVD 4127 W ADAMS ST 2740 W LEXINGTON ST 4131 W JACKSON BLVD 3122 W HARRISON ST 4406 W WILCOX ST 4258 W CONGRESS PKWY 225 N LATROBE AVE | Owned by City - | RT-4 RT-4 RT-4 RT-4 RT-4 B3-3 RT-4 RT-4 RS-3 | 28 EAST GARFIELD PARK 28 WEST GARFIELD PARK 28 WEST GARFIELD PARK 28 WEST GARFIELD PARK 28 EAST GARFIELD PARK 28 WEST GARFIELD PARK 28 AUSTIN | Partially Verified Partially Verified Partially Verified Partially Verified Partially Verified Unverified Partially Verified Unverified Unverified Unverified Unverified Unverified Unverified Unverified Unverified | 4/10/1975 - 1/9/1987 - 12/29/1975 - 1/20/1977 - 5/18/1972 - |
| 16-15-217-014-0000 16-15-214-013-0000 16-15-214-013-0000 16-13-218-010-0000 16-13-129-037-0000 16-13-129-037-0000 16-15-225-025-0000 16-09-313-003-00000 16-09-323-303-00000 16-10-328-019-0000 | 4145 W MONROE ST 4223 W JACKSON BIVD 4127 W ADAMS ST 2740 W LEXINGTON ST 4131 W JACKSON BIVD 3122 W HARRISON ST 4406 W WILCOX ST 4258 W CONGRESS PKWY 225 N LATROBE AVE 18 N LATROBE AVE | Owned by City | RT-4 RT-4 RT-4 RT-4 RT-4 B3-3 RT-4 RT-4 RS-3 RS-3 | 28 EAST GARFIELD PARK 28 WEST GARFIELD PARK 28 WEST GARFIELD PARK 28 WEST GARFIELD PARK 28 EAST GARFIELD PARK 28 WEST GARFIELD PARK 28 EAST GARFIELD PARK 28 WEST GARFIELD PARK 28 WEST GARFIELD PARK 28 WEST GARFIELD PARK 28 WEST GARFIELD PARK 28 AUSTIN 28 AUSTIN | Partially Verified Partially Verified Partially Verified Partially Verified Partially Verified Unverified | 4/10/1975 - 1/9/1987 - 1/9/1987 - 1/2/9/1975 - 1/20/1977 - 5/18/1972 - 6/30/1971 |
| 16-15-217-014-0000 16-13-214-013-0000 16-13-404-026-0000 16-15-218-010-0000 16-13-129-037-0000 16-15-107-043-0000 16-15-225-025-0000 16-09-313-003-0000 16-09-323-030-0000 | 4145 W MONROE ST 4223 W JACKSON BLVD 4127 W ADAMS ST 2740 W LEXINGTON ST 4131 W JACKSON BLVD 3122 W HARRISON ST 4406 W WILCOX ST 4258 W CONGRESS PKWY 225 N LATROBE AVE 18 N LATROBE AVE 4742 W MADISON ST | Owned by City - | RT-4 RT-4 RT-4 RT-4 RT-4 B3-3 RT-4 RT-4 RS-3 RS-3 B3-2 | 28 EAST GARFIELD PARK 28 WEST GARFIELD PARK 28 WEST GARFIELD PARK 28 WEST GARFIELD PARK 28 EAST GARFIELD PARK 28 WEST GARFIELD PARK 28 AUSTIN 28 AUSTIN 28 AUSTIN | Partially Verified Partially Verified Partially Verified Partially Verified Partially Verified Unverified | 4/10/1975 - 1/9/1987 - 12/29/1975 - 1/20/1977 - 5/18/1972 - |
| 16-15-217-014-0000 16-15-214-013-0000 16-13-404-026-0000 16-15-218-010-0000 16-13-129-037-0000 16-15-107-043-0000 16-15-225-025-0000 16-09-313-003-00000 16-10-328-019-0000 16-10-328-31-013-00000 16-10-331-013-00000 | 4145 W MONROE ST 4223 W JACKSON BIVD 4127 W ADAMS ST 2740 W LEXINGTON ST 4131 W JACKSON BIVD 3122 W HARRISON ST 4406 W WILCOX ST 4258 W CONGRESS PKWY 225 N LATROBE AVE 18 N LATROBE AVE 4742 W MADISON ST 3949 W ADAMS ST 4421 W WASHINGTON BIVD | Owned by City | RT-4 RT-4 RT-4 RT-4 RT-4 B3-3 RT-4 RT-4 RS-3 RS-3 B3-2 RM-5 RT-4 | 28 EAST GARFIELD PARK 28 WEST GARFIELD PARK 28 WEST GARFIELD PARK 28 WEST GARFIELD PARK 28 EAST GARFIELD PARK 28 EAST GARFIELD PARK 28 WEST GARFIELD PARK 28 WEST GARFIELD PARK 28 WEST GARFIELD PARK 28 WEST GARFIELD PARK 28 AUSTIN 28 AUSTIN 28 AUSTIN 28 WEST GARFIELD PARK 28 WEST GARFIELD PARK 28 WEST GARFIELD PARK 28 WEST GARFIELD PARK | Partially Verified Partially Verified Partially Verified Partially Verified Partially Verified Unverified | 4/10/1975 - 1/9/1987 - 12/29/1975 - 1/20/1977 - 5/18/1972 - 6/30/1971 - |
| 16-15-217-014-0000 16-15-214-013-0000 16-13-404-026-0000 16-13-218-010-0000 16-13-129-037-0000 16-13-129-037-0000 16-15-225-025-0000 16-09-313-003-00000 16-10-328-019-0000 16-10-328-019-0000 16-10-3103-000000 16-10-3103-00000000000000000000000000000 | 4145 W MONROE ST 4223 W JACKSON BILVD 4127 W ADAMS ST 2740 W LEXINGTON ST 4131 W JACKSON BILVD 3122 W HARRISON ST 4406 W WILCOX ST 4258 W CONGRESS PKWY 225 N LATROBE AVE 18 N LATROBE AVE 18 N LATROBE AVE 4742 W MADISON ST 3949 W ADAMS ST 4421 W WASHINGTON BILVD 4543 W HARRISON ST | Owned by City | RT-4 RT-4 RT-4 RT-4 B3-3 RT-4 RT-4 RS-3 RS-3 B3-2 RM-5 RT-4 M1-2 | 28 EAST GARFIELD PARK 28 WEST GARFIELD PARK 28 WEST GARFIELD PARK 28 WEST GARFIELD PARK 28 EAST GARFIELD PARK 28 WEST GARFIELD PARK 28 AUSTIN 28 AUSTIN 28 AUSTIN 28 AUSTIN 28 WEST GARFIELD PARK | Partially Verified Partially Verified Partially Verified Partially Verified Partially Verified Unverified Partially Verified Partially Verified Partially Verified | 4/10/1975 - 1/9/1987 - 1/9/1987 - 1/2/9/1975 - 1/20/1977 - 5/18/1972 - 6/30/1971 |
| 16-15-217-014-0000 16-15-214-013-0000 16-15-218-010-0000 16-13-129-037-0000 16-13-129-037-0000 16-13-129-037-0000 16-09-313-003-0000 16-09-323-030-0000 16-10-328-019-0000 16-10-331-013-00000 16-10-331-013-00000 16-10-331-013-00000 16-10-104-032-00000 | 4145 W MONROE ST 4223 W JACKSON BLVD 4127 W ADAMS ST 2740 W LEXINGTON ST 4131 W JACKSON BLVD 3122 W HARRISON ST 4406 W WILCOX ST 4258 W CONGRESS PKWY 225 N LATROBE AVE 18 N LATROBE AVE 18 N LATROBE AVE 19 W MADISON ST 3949 W ADAMS ST 4421 W WASHINGTON BLVD 4543 W HARRISON ST 4720 W ERIE ST | Owned by City - | RT-4 RT-4 RT-4 RT-4 RT-4 B3-3 RT-4 RS-3 RS-3 B3-2 RM-5 RT-4 M1-2 RS-3 | 28 EAST GARFIELD PARK 28 WEST GARFIELD PARK 28 WEST GARFIELD PARK 28 WEST GARFIELD PARK 28 EAST GARFIELD PARK 28 EAST GARFIELD PARK 28 WEST GARFIELD PARK 28 WEST GARFIELD PARK 28 WEST GARFIELD PARK 28 WEST GARFIELD PARK 28 AUSTIN 28 AUSTIN 28 AUSTIN 28 WEST GARFIELD PARK | Partially Verified Partially Verified Partially Verified Partially Verified Partially Verified Unverified Unverified Unverified Unverified Unverified Unverified Unverified Partially Verified Unverified Partially Verified Unverified Partially Verified Unverified | 4/10/1975 - 1/9/1987 - 12/29/1975 - 1/20/1977 - 5/18/1972 - 6/30/1971 3/1/1978 - 2/3/1975 - |
| 16-15-217-014-0000 16-15-214-013-0000 16-13-404-026-0000 16-15-218-010-0000 16-13-129-037-0000 16-15-129-037-0000 16-15-225-025-0000 16-09-313-003-00000 16-10-328-019-0000 16-10-328-019-0000 16-11-313-013-00000 16-15-131-1020-00000 16-10-104-032-00000 16-13-311-025-00000 | 4145 W MONROE ST 4223 W JACKSON BIVD 4127 W ADAMS ST 2740 W LEXINGTON ST 4131 W JACKSON BIVD 3122 W HARRISON ST 4406 W WILCOX ST 4258 W CONGRESS PKWY 225 N LATROBE AVE 18 N LATROBE AVE 4742 W MADISON ST 3949 W ADAMS ST 4421 W WASHINGTON BIVD 4543 W HARRISON ST 4720 W ERIE ST 2840 W POLK ST | Owned by City | RT-4 RT-4 RT-4 RT-4 RT-4 B3-3 RT-4 RS-3 RS-3 B3-2 RM-5 RT-4 M1-2 RS-3 | 28 EAST GARFIELD PARK 28 WEST GARFIELD PARK 28 WEST GARFIELD PARK 28 WEST GARFIELD PARK 28 EAST GARFIELD PARK 28 EAST GARFIELD PARK 28 WEST GARFIELD PARK 28 WEST GARFIELD PARK 28 WEST GARFIELD PARK 28 WEST GARFIELD PARK 28 AUSTIN 28 AUSTIN 28 AUSTIN 28 WEST GARFIELD PARK 28 AUSTIN 28 AUSTIN 38 AUSTIN 48 A | Partially Verified Partially Verified Partially Verified Partially Verified Partially Verified Unverified Partially Verified Unverified Partially Verified | 4/10/1975 - 1/9/1987 - 1/9/1987 - 1/20/1975 - 1/20/1977 - 5/18/1972 - 6/30/1971 |
| 16-15-217-014-0000 16-15-214-013-0000 16-13-404-026-0000 16-13-218-010-0000 16-13-129-037-0000 16-13-129-037-0000 16-15-225-025-0000 16-09-313-003-00000 16-10-328-019-0000 16-10-328-019-0000 16-10-311-020-0000 16-10-311-020-0000 16-11-311-025-00000 16-13-311-025-00000 16-13-311-025-00000 16-13-311-025-00000 16-13-311-025-00000 | 4145 W MONROE ST 4223 W JACKSON BILVD 4127 W ADAMS ST 2740 W LEXINGTON ST 4131 W JACKSON BILVD 3122 W HARRISON ST 4406 W WILCOX ST 4258 W CONGRESS PKWY 225 N LATROBE AVE 18 N LATROBE AVE 18 N LATROBE AVE 4742 W MADISON ST 3949 W ADAMS ST 4421 W WASHINGTON BILVD 4543 W HARRISON ST 4720 W ERIE ST 2840 W POLK ST 3449 W MADISON ST | Owned by City - | RT-4 RT-4 RT-4 RT-4 RT-4 RT-4 RT-4 RS-3 RS-3 B3-2 RM-5 RT-4 M1-2 RS-3 RT-4 | 28 EAST GARFIELD PARK 28 WEST GARFIELD PARK 28 WEST GARFIELD PARK 28 WEST GARFIELD PARK 28 EAST GARFIELD PARK 28 WEST GARFIELD PARK 28 AUSTIN 28 AUSTIN 28 AUSTIN 28 WEST GARFIELD PARK 28 AUSTIN 28 EAST GARFIELD PARK 28 EAST GARFIELD PARK 28 EAST GARFIELD PARK | Partially Verified Partially Verified Partially Verified Partially Verified Partially Verified Unverified Unverified Unverified Unverified Unverified Unverified Unverified Partially Verified Unverified Unverified Partially Verified Unverified Partially Verified Partially Verified Partially Verified Partially Verified Partially Verified | 4/10/1975 - 1/9/1987 - 12/29/1975 - 1/20/1977 - 5/18/1972 - 6/30/1971 - 3/11/1978 - 2/3/1975 - 7/6/1979 - 3/24/1970 - |
| 16-15-217-014-0000 16-15-214-013-0000 16-15-214-013-0000 16-13-29-037-0000 16-13-129-037-0000 16-13-129-037-0000 16-13-129-037-0000 16-09-313-003-0000 16-09-323-030-0000 16-10-328-019-0000 16-10-331-013-0000 16-11-311-02 | 4145 W MONROE ST 4223 W JACKSON BLVD 4127 W ADAMS ST 2740 W LEXINGTON ST 4131 W JACKSON BLVD 3122 W HARRISON ST 4406 W WILCOX ST 4258 W CONGRESS PKWY 225 N LATROBE AVE 18 N LATROBE AVE 18 N LATROBE AVE 4742 W MADISON ST 3949 W ADAMS ST 4421 W WASHINGTON BLVD 4543 W HARRISON ST 4720 W ERIE ST 2840 W POLK ST 3449 W MADISON ST 3421 S HOMAN AVE | Owned by City - | RT-4 RT-4 RT-4 RT-4 RT-4 B3-3 RT-4 RT-4 RS-3 B3-2 RM-5 RT-4 M1-2 RS-3 RT-4 C1-3 RM-5 | 28 EAST GARFIELD PARK 28 WEST GARFIELD PARK 28 WEST GARFIELD PARK 28 WEST GARFIELD PARK 28 EAST GARFIELD PARK 28 EAST GARFIELD PARK 28 WEST GARFIELD PARK 28 WEST GARFIELD PARK 28 WEST GARFIELD PARK 28 WEST GARFIELD PARK 28 AUSTIN 28 AUSTIN 28 WEST GARFIELD PARK 28 WEST GARFIELD PARK 28 WEST GARFIELD PARK 28 WEST GARFIELD PARK 28 AUSTIN 28 EAST GARFIELD PARK 28 AUSTIN 28 EAST GARFIELD PARK 28 AUSTIN 28 EAST GARFIELD PARK | Partially Verified Partially Verified Partially Verified Partially Verified Partially Verified Partially Verified Unverified Unverified Unverified Unverified Unverified Unverified Partially Verified Unverified Partially Verified Unverified Partially Verified Partially Verified Partially Verified Partially Verified Partially Verified | 4/10/1975 - 1/9/1987 - 12/29/1975 - 1/20/1977 - 5/18/1972 - 6/30/1971 3/1/1978 - 2/3/1975 - 7/6/1979 - 3/24/1970 - 9/27/1971 - |
| 16-15-217-014-0000 16-15-214-013-0000 16-13-2404-026-0000 16-13-218-010-0000 16-13-129-037-0000 16-13-129-037-0000 16-15-225-025-0000 16-09-313-003-00000 16-10-328-019-0000 16-10-328-019-0000 16-15-131-020-0000 16-15-131-020-0000 16-13-31-013-00000 16-13-31-013-00000 16-13-31-013-00000 16-13-31-013-00000 16-13-31-013-000000 16-13-31-013-000000000000000000000000000 | 4145 W MONROE ST 4223 W JACKSON BIVD 4127 W ADAMS ST 2740 W LEXINGTON ST 4131 W JACKSON BIVD 3122 W HARRISON ST 4406 W WILCOX ST 4258 W CONGRESS PKWY 225 N LATROBE AVE 18 N LATROBE AVE 4742 W MADISON ST 3949 W ADAMS ST 4421 W WASHINGTON BLVD 4543 W HARRISON ST 4720 W ERIE ST 2840 W POLK ST 3449 W MADISON ST 321 S HOMAN AVE 2728 W FLOURNOY ST | Owned by City | RT-4 RT-4 RT-4 RT-4 RT-4 RT-4 RT-4 RT-3 RS-3 RS-3 B3-2 RM-5 RT-4 M1-2 RS-3 RT-4 C1-3 RM-5 RT-4 C1-3 RM-5 | 28 EAST GARFIELD PARK 28 WEST GARFIELD PARK 28 WEST GARFIELD PARK 28 WEST GARFIELD PARK 28 EAST GARFIELD PARK 28 EAST GARFIELD PARK 28 WEST GARFIELD PARK 28 WEST GARFIELD PARK 28 WEST GARFIELD PARK 28 AUSTIN 28 AUSTIN 28 AUSTIN 28 WEST GARFIELD PARK 28 EAST GARFIELD PARK | Partially Verified Partially Verified Partially Verified Partially Verified Partially Verified Partially Verified Unverified Unverified Unverified Unverified Unverified Unverified Unverified Unverified Partially Verified | 4/10/1975 - 1/9/1987 - 12/29/1975 - 1/20/1977 - 5/18/1972 - 6/30/1971 - 3/1/1978 - 2/3/1975 - 7/6/1979 - 3/24/1970 - 9/27/1971 - 1/6/1983 - |
| 16-15-217-014-0000 16-15-214-013-0000 16-13-240-013-0000 16-13-218-010-0000 16-13-129-037-0000 16-13-129-037-0000 16-13-25-025-0000 16-09-313-003-0000 16-10-328-019-0000 16-10-328-019-0000 16-10-313-013-00000 16-10-313-013-00000 16-11-311-020-0000 16-11-311-020-0000 16-11-311-020-0000 16-11-31-01-01-01-01-01-01-01-01-01-01-01-01-01 | 4145 W MONROE ST 4223 W JACKSON BLVD 4127 W ADAMS ST 2740 W LEXINGTON ST 4131 W JACKSON BLVD 3122 W HARRISON ST 4406 W WILCOX ST 4258 W CONGRESS PKWY 225 N LATROBE AVE 18 N LATROBE AVE 1474 LATROBE AVE 4742 W MADISON ST 3949 W ADAMS ST 4421 W WASHINGTON BLVD 4543 W HARRISON ST 4720 W ERIE ST 2840 W POLK ST 3449 W MADISON ST 321 S HOMAN AVE 2728 W FLOURNOY ST 3848 W ADAMS ST | Owned by City - | RT-4 RT-4 RT-4 RT-4 RT-4 RT-4 RT-4 RT-4 | 28 EAST GARFIELD PARK 28 WEST GARFIELD PARK 28 WEST GARFIELD PARK 28 WEST GARFIELD PARK 28 EAST GARFIELD PARK 28 WEST GARFIELD PARK 28 AUSTIN 28 AUSTIN 28 AUSTIN 28 WEST GARFIELD PARK 28 EAST GARFIELD PARK | Partially Verified Partially Verified Partially Verified Partially Verified Partially Verified Partially Verified Unverified Unverified Unverified Unverified Unverified Unverified Unverified Partially Verified Unverified Partially Verified | 4/10/1975 - 1/9/1987 - 12/29/1975 - 1/20/1977 - 5/18/1972 - 6/30/1971 - 3/1/1978 - 2/3/1975 - 7/6/1979 - 3/24/1970 - 9/27/1971 - 1/6/1983 - 7/2/1970 - |
| 16-15-217-014-0000 16-15-214-013-0000 16-15-218-010-0000 16-15-218-010-0000 16-15-218-010-0000 16-15-218-010-0000 16-15-25-025-0000 16-15-25-025-0000 16-09-323-030-0000 16-10-328-019-0000 16-10-328-019-0000 16-11-311-020-0000 16-11-311-020-0000 16-13-311-020-0000 16-13-311-020-0000 16-13-311-020-0000 16-13-311-020-0000 16-13-311-020-0000 16-14-105-018-0000 16-14-105-018-00000 16-13-303-041-00000 16-13-303-041-00000 | 4145 W MONROE ST 4223 W JACKSON BLVD 4127 W ADAMS ST 2740 W LEXINGTON ST 4131 W JACKSON BLVD 3122 W HARRISON ST 4406 W WILCOX ST 4258 W CONGRESS PKWY 225 N LATROBE AVE 18 N LATROBE AVE 18 N LATROBE AVE 4742 W MADISON ST 3949 W ADAMS ST 4421 W WASHINGTON BLVD 4543 W HARRISON ST 4720 W ERIE ST 2840 W POLK ST 3449 W MADISON ST 321 S HOMAN AVE 2728 W FLOURNOY ST 3848 W ADAMS ST | Owned by City | RT-4 RT-4 RT-4 RT-4 RT-4 B3-3 RT-4 RT-4 RS-3 RS-3 RS-3 RS-3 RS-3 RT-4 M1-2 RS-3 RT-4 C1-3 RM-5 RT-4 RM-5 RT-4 RM-5 RT-4 | 28 EAST GARFIELD PARK 28 WEST GARFIELD PARK 28 WEST GARFIELD PARK 28 WEST GARFIELD PARK 28 EAST GARFIELD PARK 28 EAST GARFIELD PARK 28 EAST GARFIELD PARK 28 WEST GARFIELD PARK 28 WEST GARFIELD PARK 28 AUSTIN 28 AUSTIN 28 AUSTIN 28 WEST GARFIELD PARK 28 EAST GARFIELD PARK | Partially Verified Partially Verified Partially Verified Partially Verified Partially Verified Unverified Unverified Unverified Unverified Unverified Unverified Unverified Unverified Partially Verified Unverified Partially Verified | 4/10/1975 - 1/9/1987 - 12/29/1975 - 1/20/1977 - 5/18/1972 - 6/30/1971 - 3/1/1978 - 2/3/1975 - 7/6/1979 - 3/24/1970 - 9/27/1971 - 1/6/1983 - |
| 16-15-217-014-0000 16-15-214-013-0000 16-13-2404-026-0000 16-13-218-010-0000 16-13-129-037-0000 16-13-129-037-0000 16-15-225-025-0000 16-09-313-003-00000 16-10-328-019-0000 16-10-328-019-0000 16-11-106-003-00000 16-15-131-020-00000 16-11-132-000000 16-11-106-003-00000000000000000000000000 | 4145 W MONROE ST 4223 W JACKSON BIVD 4127 W ADAMS ST 2740 W LEXINGTON ST 4131 W JACKSON BIVD 3122 W HARRISON ST 4406 W WILCOX ST 4258 W CONGRESS PKWY 225 N LATROBE AVE 18 N LATROBE AVE 4742 W MADISON ST 3949 W ADAMS ST 4421 W WASHINGTON BIVD 4543 W HARRISON ST 4720 W ERIE ST 2840 W POLK ST 3449 W MADISON ST 3215 HOMMAN AVE 2728 W FLOURNOY ST 3848 W ADAMS ST 4808 W FLOURNOY ST 4930 W GLOUNNOY ST 4930 W GLOUNNOY ST 4930 W GLOUNNOY ST | Owned by City | RT-4 RT-4 RT-4 RT-4 RT-4 RT-4 RT-4 RT-4 | 28 EAST GARFIELD PARK 28 WEST GARFIELD PARK 28 WEST GARFIELD PARK 28 WEST GARFIELD PARK 28 EAST GARFIELD PARK 28 EAST GARFIELD PARK 28 EAST GARFIELD PARK 28 WEST GARFIELD PARK 28 WEST GARFIELD PARK 28 WEST GARFIELD PARK 28 AUSTIN 28 AUSTIN 28 AUSTIN 28 WEST GARFIELD PARK 28 WEST GARFIELD PARK 28 WEST GARFIELD PARK 28 WEST GARFIELD PARK 28 EAST GARFIELD PARK | Partially Verified Partially Verified Partially Verified Partially Verified Partially Verified Partially Verified Unverified Unverified Unverified Unverified Unverified Unverified Partially Verified Unverified Partially Verified | 4/10/1975 - 1/9/1987 - 12/29/1975 - 1/20/1977 - 5/18/1972 - 6/30/1971 - 3/1/1978 - 2/3/1975 - 7/6/1979 - 3/24/1970 - 9/27/1971 - 1/6/1983 - 7/2/1970 - |
| 16-15-217-014-0000 16-15-214-013-0000 16-13-244-026-0000 16-13-218-010-0000 16-13-129-037-0000 16-13-129-037-0000 16-15-225-025-0000 16-09-313-003-0000 16-10-328-019-0000 16-10-328-019-0000 16-10-328-019-0000 16-11-311-020-0000 16-11-311-020-0000 16-11-311-020-0000 16-11-311-020-0000 16-11-311-020-0000 16-13-310-30-0000 16-13-310-30-0000 16-13-303-00000 16-13-303-00000 16-13-303-00000 16-13-303-00000 16-13-303-00000 16-13-303-000000 16-13-303-000000000000000000000000000000 | 4145 W MONROE ST 4223 W JACKSON BLVD 4127 W ADAMS ST 2740 W LEXINGTON ST 4131 W JACKSON BLVD 3132 W HARRISON ST 4406 W WILCOX ST 4258 W CONGRESS PKWY 225 N LATROBE AVE 18 N LATROBE AVE 18 N LATROBE AVE 14742 W MADISON ST 3949 W ADAMS ST 4421 W WASHINGTON BLVD 4543 W HARRISON ST 4720 W ERIE ST 2840 W POLK ST 3449 W MADISON ST 321 S HOMAN AVE 2728 W FLOURNOY ST 3848 W ADAMS ST 2808 W FLOURNOY ST 3848 W ADAMS ST 2808 W FLOURNOY ST 4030 W GLADYS AVE 4611 W SUPERIOR ST | Owned by City - | RT-4 RT-4 RT-4 RT-4 RT-4 RT-4 RT-4 RT-4 | 28 EAST GARFIELD PARK 28 WEST GARFIELD PARK 28 WEST GARFIELD PARK 28 WEST GARFIELD PARK 28 EAST GARRIELD PARK 28 WEST GARFIELD PARK 28 AUSTIN 28 AUSTIN 28 AUSTIN 28 WEST GARFIELD PARK 28 WEST GARFIELD PARK 28 WEST GARFIELD PARK 28 WEST GARFIELD PARK 28 EAST GARFIE | Partially Verified Partially Verified Partially Verified Partially Verified Partially Verified Partially Verified Unverified Unverified Unverified Unverified Unverified Unverified Unverified Unverified Partially Verified Unverified Partially Verified | 4/10/1975 - 1/9/1987 - 12/29/1975 - 1/20/1977 - 5/18/1972 - 6/30/1971 - 3/1/1978 - 2/3/1975 - 7/6/1979 - 3/24/1970 - 9/27/1971 - 1/6/1983 - 7/2/1970 - |
| 16-15-217-014-0000 16-15-214-013-0000 16-15-214-013-0000 16-15-218-010-0000 16-15-218-010-0000 16-15-218-010-0000 16-15-25-025-0000 16-10-328-010-0000 16-10-328-019-0000 16-10-328-019-0000 16-10-331-013-0000 16-10-311-020-0000 16-13-311-025-0000 16-13-311-025-0000 16-13-311-025-0000 16-13-310-0000 16-13-30-0000 16-13-30-0000 16-13-30-0000 16-13-30-0000 16-13-10-0000 16-13-10-00000 16-13-10-0000 16-13-10-0000 16-13-10-0000 16-13-10-0000 16-13-10-0000 16-13-10-0000 16-13-10-0000 | 4145 W MONROE ST 4223 W JACKSON BLVD 4127 W ADAMS ST 2740 W LEXINGTON ST 4131 W JACKSON BLVD 3122 W HARRISON ST 4406 W WILCOX ST 4258 W CONGRESS PKWY 225 N LATROBE AVE 18 N LATROBE AVE 18 N LATROBE AVE 4742 W MADISON ST 3949 W ADAMS ST 4421 W WASHINGTON BLVD 4543 W HARRISON ST 4720 W ERIE ST 2840 W POLK ST 3449 W MADISON ST 321 S HOMAN AVE 2728 W FLOURNOY ST 3848 W ADAMS ST 2808 W FLOURNOY ST 4030 W GLADYS AVE 4611 W SUPERIOR ST 45506 W FULTON ST | Owned by City | RT-4 RT-4 RT-4 RT-4 RT-4 B3-3 RT-4 RT-4 RS-3 RS-3 RS-3 RS-3 RS-3 RT-4 M1-2 RS-5 RT-4 RM-5 RT-4 RM-5 RT-4 RM-5 RT-4 RM-5 RT-4 RM-5 RT-4 RM-1 RM-1 RM-1 RM-1 | 28 EAST GARFIELD PARK 28 WEST GARFIELD PARK 28 WEST GARFIELD PARK 28 WEST GARFIELD PARK 28 EAST GARFIELD PARK 28 EAST GARFIELD PARK 28 EAST GARFIELD PARK 28 WEST GARFIELD PARK 28 WEST GARFIELD PARK 28 WEST GARFIELD PARK 28 AUSTIN 28 AUSTIN 28 AUSTIN 28 WEST GARFIELD PARK 28 WEST GARFIELD PARK 28 WEST GARFIELD PARK 28 WEST GARFIELD PARK 28 EAST GARFIELD PARK 28 WEST GARFIELD PARK | Partially Verified Partially Verified Partially Verified Partially Verified Partially Verified Partially Verified Unverified Unverified Unverified Unverified Unverified Unverified Partially Verified Partially Verified Unverified Partially Verified Unverified Unverified Unverified Unverified Unverified Unverified Unverified Unverified | 4/10/1975 - 1/9/1987 - 12/29/1975 - 1/20/1977 - 5/18/1972 - 6/30/1971 3/1/1978 - 2/3/1975 - 7/6/1979 - 3/24/1970 - 9/27/1971 - 1/6/1983 - 7/2/1970 - 4/2/1970 - |
| 16-15-217-014-0000 16-15-214-013-0000 16-13-244-026-0000 16-13-218-010-0000 16-13-129-037-0000 16-13-129-037-0000 16-15-225-025-0000 16-09-313-003-0000 16-10-328-019-0000 16-10-328-019-0000 16-10-328-019-0000 16-11-311-020-0000 16-11-311-020-0000 16-11-311-020-0000 16-11-311-020-0000 16-11-311-020-0000 16-13-310-30-0000 16-13-310-30-0000 16-13-303-00000 16-13-303-00000 16-13-303-00000 16-13-303-00000 16-13-303-00000 16-13-303-000000 16-13-303-000000000000000000000000000000 | 4145 W MONROE ST 4223 W JACKSON BLVD 4127 W ADAMS ST 2740 W LEXINGTON ST 4131 W JACKSON BLVD 3132 W HARRISON ST 4406 W WILCOX ST 4258 W CONGRESS PKWY 225 N LATROBE AVE 18 N LATROBE AVE 18 N LATROBE AVE 14742 W MADISON ST 3949 W ADAMS ST 4421 W WASHINGTON BLVD 4543 W HARRISON ST 4720 W ERIE ST 2840 W POLK ST 3449 W MADISON ST 321 S HOMAN AVE 2728 W FLOURNOY ST 3848 W ADAMS ST 2808 W FLOURNOY ST 3848 W ADAMS ST 2808 W FLOURNOY ST 4030 W GLADYS AVE 4611 W SUPERIOR ST | Owned by City - | RT-4 RT-4 RT-4 RT-4 RT-4 RT-4 RT-4 RT-4 | 28 EAST GARFIELD PARK 28 WEST GARFIELD PARK 28 WEST GARFIELD PARK 28 WEST GARFIELD PARK 28 EAST GARRIELD PARK 28 WEST GARFIELD PARK 28 AUSTIN 28 AUSTIN 28 AUSTIN 28 WEST GARFIELD PARK 28 WEST GARFIELD PARK 28 WEST GARFIELD PARK 28 WEST GARFIELD PARK 28 EAST GARFIE | Partially Verified Partially Verified Partially Verified Partially Verified Partially Verified Partially Verified Unverified Unverified Unverified Unverified Unverified Unverified Unverified Unverified Partially Verified Unverified Partially Verified | 4/10/1975 - 1/9/1987 - 12/29/1975 - 1/20/1977 - 5/18/1972 - 6/30/1971 - 3/1/1978 - 2/3/1975 - 7/6/1979 - 3/24/1970 - 9/27/1971 - 1/6/1983 - 7/2/1970 - |
| 16-15-217-014-0000 16-15-214-013-0000 16-15-214-013-0000 16-15-218-010-0000 16-15-218-010-0000 16-15-218-010-0000 16-15-25-025-0000 16-10-328-010-0000 16-10-328-019-0000 16-10-328-019-0000 16-10-331-013-0000 16-10-311-020-0000 16-13-311-025-0000 16-13-311-025-0000 16-13-311-025-0000 16-13-310-0000 16-13-30-0000 16-13-30-0000 16-13-30-0000 16-13-30-0000 16-13-30-0000 16-13-10-00000 16-13-10-0000 16-13-10-0000 16-13-10-0000 16-13-10-0000 16-13-10-0000 16-13-10-0000 16-13-10-0000 | 4145 W MONROE ST 4223 W JACKSON BLVD 4127 W ADAMS ST 2740 W LEXINGTON ST 4131 W JACKSON BLVD 3122 W HARRISON ST 4406 W WILCOX ST 4258 W CONGRESS PKWY 225 N LATROBE AVE 18 N LATROBE AVE 18 N LATROBE AVE 4742 W MADISON ST 3949 W ADAMS ST 4421 W WASHINGTON BLVD 4543 W HARRISON ST 4720 W ERIE ST 2840 W POLK ST 3449 W MADISON ST 321 S HOMAN AVE 2728 W FLOURNOY ST 3848 W ADAMS ST 2808 W FLOURNOY ST 4030 W GLADYS AVE 4611 W SUPERIOR ST 45506 W FULTON ST | Owned by City | RT-4 RT-4 RT-4 RT-4 RT-4 B3-3 RT-4 RT-4 RS-3 RS-3 RS-3 RS-3 RS-3 RT-4 M1-2 RS-5 RT-4 RM-5 RT-4 RM-5 RT-4 RM-5 RT-4 RM-5 RT-4 RM-5 RT-4 RM-1 RM-1 RM-1 RM-1 | 28 EAST GARFIELD PARK 28 WEST GARFIELD PARK 28 WEST GARFIELD PARK 28 WEST GARFIELD PARK 28 EAST GARFIELD PARK 28 EAST GARFIELD PARK 28 EAST GARFIELD PARK 28 WEST GARFIELD PARK 28 WEST GARFIELD PARK 28 WEST GARFIELD PARK 28 AUSTIN 28 AUSTIN 28 AUSTIN 28 WEST GARFIELD PARK 28 WEST GARFIELD PARK 28 WEST GARFIELD PARK 28 WEST GARFIELD PARK 28 EAST GARFIELD PARK 28 WEST GARFIELD PARK | Partially Verified Partially Verified Partially Verified Partially Verified Partially Verified Partially Verified Unverified Unverified Unverified Unverified Unverified Unverified Partially Verified Partially Verified Unverified Partially Verified Unverified Unverified Unverified Unverified Unverified Unverified Unverified Unverified | 4/10/1975 - 1/9/1987 - 12/29/1975 - 1/20/1977 - 5/18/1972 - 6/30/1971 3/1/1978 - 2/3/1975 - 7/6/1979 - 3/24/1970 - 9/27/1971 - 1/6/1983 - 7/2/1970 - 4/2/1970 - |
| 16-15-217-014-0000 16-15-214-013-0000 16-13-2404-026-0000 16-13-218-010-0000 16-13-129-037-0000 16-13-129-037-0000 16-15-225-025-0000 16-09-313-003-0000 16-10-328-019-0000 16-10-328-019-0000 16-11-310-0000 16-11-31-010-0000 16-11-311-025-0000 16-11-311-025-0000 16-11-310-010-0000 16-11-310-010-0000 16-11-310-010-0000 16-11-310-010-0000 16-11-310-010-0000 16-11-310-010-0000 16-11-310-010-0000 16-11-310-010-0000 16-11-310-010-0000 16-11-310-010-0000 16-11-310-010-0000 16-11-310-010-0000 16-11-310-010-00000 16-11-310-010-00000 16-11-310-010-00000 16-11-310-010-00000 16-11-310-010-00000 16-11-310-010-00000 16-11-310-010-00000 | 4145 W MONROE ST 4223 W JACKSON BIVD 4127 W ADAMS ST 2740 W LEXINGTON ST 4131 W JACKSON BIVD 3122 W HARRISON ST 4406 W WILCOX ST 4258 W CONGRESS PKWY 225 N LATROBE AVE 18 N LATROBE AVE 4742 W MADISON ST 3499 W ADAMS ST 4421 W WASHINGTON BIVD 4543 W HARRISON ST 4720 W ERIE ST 2840 W POLK ST 3449 W MADISON ST 3215 HOMMAN AVE 2728 W FLOURNOY ST 3848 W ADAMS ST 4030 W GLADYS AVE 4611 W SUPERIOR ST 4030 W GLADYS AVE 4611 W SUPERIOR ST 4506 W FLUTON ST 3108 W HARRISON ST | Owned by City | RT-4 RT-4 RT-4 RT-4 RT-4 RT-4 RT-4 RT-3 RS-3 RS-3 RS-3 RS-3 RS-3 RT-4 M1-2 RS-3 RT-4 RM-5 RT-4 RT-4 RT-4 RT-4 RT-4 RT-4 RT-4 RT-2 RT-3 RT-3 RT-4 RT-4 RT-4 RT-4 RT-4 RT-4 RT-4 RT-4 | 28 EAST GARFIELD PARK 28 WEST GARFIELD PARK 28 WEST GARFIELD PARK 28 WEST GARFIELD PARK 28 EAST GARFIELD PARK 28 EAST GARFIELD PARK 28 EAST GARFIELD PARK 28 WEST GARFIELD PARK 28 WEST GARFIELD PARK 28 AUSTIN 28 AUSTIN 28 AUSTIN 28 AUSTIN 28 WEST GARFIELD PARK 28 WEST GARFIELD PARK 28 WEST GARFIELD PARK 28 EAST GARFIELD PARK 28 WEST GARFIELD PARK 28 AUSTIN 38 WEST GARFIELD PARK 38 PARFIELD PARK 38 PARFI | Partially Verified Partially Verified Partially Verified Partially Verified Partially Verified Partially Verified Unverified Unverified Unverified Unverified Unverified Unverified Unverified Partially Verified Unverified Partially Verified Unverified Unverified Unverified Partially Verified Partially Verified | 4/10/1975 - 1/9/1987 - 12/29/1975 - 1/20/1977 - 5/18/1972 - 6/30/1971 - 3/1/1978 - 2/3/1975 - 7/6/1979 - 3/24/1970 - 9/27/1971 - 1/6/1983 - 7/2/1970 - 4/2/1970 - 6/30/1971 - |
| 16-15-217-014-0000 16-15-214-013-0000 16-13-244-013-0000 16-13-2404-026-0000 16-13-218-010-0000 16-13-129-037-0000 16-13-129-037-0000 16-15-225-025-0000 16-09-313-003-00000 16-10-328-019-0000 16-10-328-019-0000 16-10-328-019-0000 16-11-104-003-00000 16-11-104-003-00000 16-11-104-010-000000 16-11-219-010-00000 16-13-310-10-000000000000000000000000000 | 4145 W MONROE ST 4223 W JACKSON BLVD 4127 W ADAMS ST 2740 W LEXINGTON ST 4131 W JACKSON BLVD 3122 W HARRISON ST 4406 W WILCOX ST 4258 W CONGRESS PKWY 225 N LATROBE AVE 18 N LATROBE AVE 1742 W MADISON ST 3949 W ADAMS ST 4421 W WASHINGTON BLVD 4543 W HARRISON ST 4720 W ERIE ST 2840 W POLK ST 3449 W MADISON ST 321 S HOMAN AVE 2728 W FLOURNOY ST 3848 W ADAMS ST 2808 W FLOURNOY ST 4030 W GLADYS AVE 4611 W SUPERIOR ST 4500 W FULTON ST 4500 W FULTON ST 3108 W HARRISON ST 3108 W HARRISON ST 3108 W HARRISON ST | Owned by City | RT-4 RT-4 RT-4 RT-4 RT-4 RT-4 RT-4 RT-4 | 28 EAST GARFIELD PARK 28 WEST GARFIELD PARK 28 WEST GARFIELD PARK 28 WEST GARFIELD PARK 28 EAST GARRIELD PARK 28 WEST GARFIELD PARK 28 AUSTIN 28 AUSTIN 28 AUSTIN 28 WEST GARFIELD PARK 28 WEST GARFIELD PARK 28 WEST GARFIELD PARK 28 WEST GARFIELD PARK 28 EAST GARFIELD PARK 28 WEST GARFIELD PARK 28 WEST GARFIELD PARK 28 WEST GARFIELD PARK 28 EAST GARFIELD PARK | Partially Verified Partially Verified Partially Verified Partially Verified Partially Verified Unverified Unverified Unverified Unverified Unverified Unverified Unverified Unverified Partially Verified Unverified Partially Verified Unverified Partially Verified Unverified Partially Verified Unverified Unverified Unverified Unverified Unverified Unverified Unverified Unverified Unverified Partially Verified Partially Verified Partially Verified Partially Verified Partially Verified | 4/10/1975 - 1/9/1987 - 12/29/1975 - 1/20/1977 - 5/18/1972 - 6/30/1971 - 3/1/1978 - 2/3/1975 - 7/6/1979 - 3/24/1970 - 9/27/1971 - 1/6/1983 - 7/2/1970 - 4/2/1970 - 6/30/1971 - |
| 16-15-217-014-0000 16-15-214-013-0000 16-15-214-013-0000 16-13-404-026-0000 16-15-218-010-0000 16-13-129-037-0000 16-13-129-037-0000 16-15-225-025-0000 16-09-313-003-0000 16-10-328-019-0000 16-10-328-019-0000 16-10-331-013-0000 16-113-11-020-0000 16-13-311-025-0000 16-13-311-025-0000 16-13-311-025-0000 16-13-310-018-0000 16-13-13-400-013-0000 16-13-13-400-013-0000 16-13-13-10-018-0000 16-13-13-10-018-0000 16-13-13-19-018-0000 16-13-13-19-018-0000 16-13-13-19-018-0000 16-13-13-19-018-0000 16-13-13-19-018-0000 16-13-113-117-00000 16-13-117-050-00000 16-13-117-050-00000 16-13-117-050-00000 16-13-117-050-00000 | 4145 W MONROE ST 4223 W JACKSON BLVD 4127 W ADAMS ST 2740 W LEXINGTON ST 4131 W JACKSON BLVD 3122 W HARRISON ST 4406 W WILCOX ST 4258 W CONGRESS PKWY 225 N LATROBE AVE 18 N LATROBE AVE 18 N LATROBE AVE 18 N LATROBE AVE 18 N LATROBE AVE 19 W MADISON ST 3949 W ADAMS ST 4421 W WASHINGTON BLVD 4543 W HARRISON ST 4720 W ERIE ST 2840 W POLK ST 3449 W MADISON ST 321 S HOMAN AVE 2728 W FLOURNOY ST 3848 W ADAMS ST 4030 W GLADYS AVE 4611 W SUPERIOR ST 4556 W FLOURNOY ST 3108 W HARRISON ST 3108 W HARRISON ST 3108 W HARRISON ST 3109 W GLADYS AVE 4611 W SUPERIOR ST 4506 W FLITON ST 3108 W HARRISON ST 3108 W HARRISON ST 3104 W FIFTH AVE 211 STROY ST | Owned by City | RT-4 RT-4 RT-4 RT-4 RT-4 RT-4 RT-4 RT-4 | 28 EAST GARFIELD PARK 28 WEST GARFIELD PARK 28 WEST GARFIELD PARK 28 WEST GARFIELD PARK 28 EAST GARFIELD PARK 28 EAST GARFIELD PARK 28 EAST GARFIELD PARK 28 WEST GARFIELD PARK 28 WEST GARFIELD PARK 28 WEST GARFIELD PARK 28 AUSTIN 28 AUSTIN 28 AUSTIN 28 WEST GARFIELD PARK 28 WEST GARFIELD PARK 28 WEST GARFIELD PARK 28 WEST GARFIELD PARK 28 EAST GARFIELD PARK 28 EAST GARFIELD PARK 28 EAST GARFIELD PARK 28 EAST GARFIELD PARK 28 WEST GARFIELD PARK 28 EAST GARFIELD PARK 28 WEST GARFIELD PARK 28 WEST GARFIELD PARK 28 WEST GARFIELD PARK 28 WEST GARFIELD PARK 28 EAST GARFIELD PARK | Partially Verified Partially Verified Partially Verified Partially Verified Partially Verified Partially Verified Unverified Unverified Unverified Unverified Unverified Unverified Unverified Unverified Partially Verified Unverified Unverified Unverified Unverified Partially Verified | 4/10/1975 - 1/9/1987 - 1/9/1987 - 1/20/1975 - 1/20/1977 - 5/18/1972 - 6/30/1971 - 3/11/1978 - 2/3/1975 - 7/6/1979 - 3/24/1970 - 9/27/1971 - 1/6/1983 - 7/2/1970 - 4/2/1970 - |
| 16-15-217-014-0000 16-15-214-013-0000 16-13-244-013-0000 16-13-2404-026-0000 16-13-218-010-0000 16-15-218-010-0000 16-15-218-010-0000 16-15-225-025-0000 16-09-313-003-00000 16-10-328-019-0000 16-10-328-019-0000 16-10-328-019-0000 16-11-104-003-00000 16-11-104-003-00000 16-11-104-003-00000 16-13-311-020-00000 16-13-311-020-00000 16-13-303-000000 16-13-303-000000000000000000000000000000 | 4145 W MONROE ST 4223 W JACKSON BLVD 4127 W ADAMS ST 2740 W LEXINGTON ST 4131 W JACKSON BLVD 3122 W HARRISON ST 4406 W WILCOX ST 4258 W CONGRESS PKWY 225 N LATROBE AVE 18 N MADISON ST 3949 W ADAMS ST 4722 W WABHINGTON BLVD 4543 W HARRISON ST 4720 W ERIE ST 2840 W POLK ST 3449 W MADISON ST 321 S HOMAN AVE 2728 W FLOURNOY ST 3848 W ADAMS ST 2808 W FLOURNOY ST 4030 W GLADYS AVE 4611 W SUPERIOR ST 4506 W FULTON ST 3108 W HARRISON ST 3104 W HIETH AVE 211 S TROY ST 725 N CICERO AVE 4404 W WILCOX ST | Owned by City | RT-4 RT-4 RT-4 RT-4 RT-4 RT-4 RT-4 RT-3 RT-3 RT-3 RT-3 RT-3 RT-5 RT-4 M1-2 RT-5 RT-4 RT-5 RT-4 RT-5 RT-4 RT-1 RT-1 RT-1 RT-1 RT-1 RT-1 RT-1 RT-1 | 28 EAST GARFIELD PARK 28 WEST GARFIELD PARK 28 WEST GARFIELD PARK 28 WEST GARFIELD PARK 28 EAST GARRIELD PARK 28 WEST GARFIELD PARK 28 AUSTIN 28 AUSTIN 28 AUSTIN 28 WEST GARFIELD PARK 28 WEST GARFIELD PARK 28 WEST GARFIELD PARK 28 WEST GARFIELD PARK 28 EAST GARFIELD PARK 28 WEST GARFIELD PARK 28 WEST GARFIELD PARK 28 WEST GARFIELD PARK 28 WEST GARFIELD PARK 28 EAST GARFIELD PARK 38 EAST GARFIE | Partially Verified Partially Verified Partially Verified Partially Verified Partially Verified Partially Verified Unverified Unverified Unverified Unverified Unverified Unverified Unverified Unverified Partially Verified Unverified Partially Verified Unverified Partially Verified Unverified Unverified Unverified Unverified Unverified Unverified Unverified Unverified Partially Verified Unverified Unverified Unverified Unverified Unverified Partially Verified | 4/10/1975 - 1/9/1987 - 12/29/1975 - 1/20/1977 - 5/18/1972 - 6/30/1971 - 3/1/1978 - 2/3/1975 - 7/6/1979 - 3/24/1970 - 9/27/1971 - 1/6/1983 - 7/2/1970 - 4/2/1970 - 6/30/1971 - |
| 16-15-217-014-0000 16-15-214-013-0000 16-13-2404-026-0000 16-13-218-010-0000 16-13-129-037-0000 16-13-129-037-0000 16-15-225-025-0000 16-09-313-003-0000 16-10-328-019-0000 16-10-328-019-0000 16-11-328-019-0000 16-11-311-020-0000 16-11-311-020-0000 16-11-311-025-0000 16-11-311-025-0000 16-11-310-0000 16-11-310-0000 16-11-310-0000 16-11-310-0000 16-11-310-018-0000 16-11-310-018-0000 16-11-310-018-0000 16-11-310-018-0000 16-11-310-018-0000 16-11-310-018-0000 16-11-310-018-0000 16-11-310-018-0000 16-11-310-018-0000 16-11-310-018-0000 16-11-310-018-0000 16-11-310-018-0000 16-11-310-018-0000 16-11-310-018-0000 16-11-310-018-0000 16-11-310-018-0000 | 4145 W MONROE ST 4223 W JACKSON BIVD 4127 W ADAMS ST 2740 W LEXINGTON ST 4131 W JACKSON BIVD 3122 W HARRISON ST 4406 W WILCOX ST 4258 W CONGRESS PKWY 225 N LATROBE AVE 18 N LATROBE AVE 4742 W MADISON ST 3499 W ADAMS ST 4421 W WASHINGTON BLVD 4543 W HARRISON ST 4720 W ERE ST 2840 W POLK ST 3449 W MADISON ST 3215 HOMAN AVE 2728 W FLOURNOY ST 3848 W ADAMS ST 4030 W GLADYS AVE 4611 W SUPERIOR ST 4506 W PULTON ST 3108 W HARRISON ST 3108 W HARRISON ST 3108 W HARRISON ST 3108 W HARRISON ST | Owned by City | RT-4 RT-4 RT-4 RT-4 RT-4 RT-4 RT-4 RT-3 RS-3 RS-3 RS-3 RS-3 RS-3 RT-4 M1-2 RT-4 RM-5 RT-4 RM-5 RT-4 RM-5 RT-4 RM-5 RT-4 RM-5 RT-4 RM-5 RT-4 RT-4 RT-4 RT-4 RT-4 RT-4 RT-4 RT-5 RT-4 RT-4 RT-5 RT-6 RT-7 RT-7 RT-7 RT-7 RT-7 RT-7 RT-7 RT-7 | 28 EAST GARFIELD PARK 28 WEST GARFIELD PARK 28 WEST GARFIELD PARK 28 WEST GARFIELD PARK 28 EAST GARFIELD PARK 28 EAST GARFIELD PARK 28 EAST GARFIELD PARK 28 WEST GARFIELD PARK 28 WEST GARFIELD PARK 28 AUSTIN 28 AUSTIN 28 AUSTIN 28 AUSTIN 28 AUSTIN 28 WEST GARFIELD PARK 28 WEST GARFIELD PARK 28 EAST GARFIELD PARK 28 WEST GARFIELD PARK 28 EAST GARFIELD PARK | Partially Verified Partially Verified Partially Verified Partially Verified Partially Verified Partially Verified Unverified Unverified Unverified Unverified Unverified Unverified Unverified Unverified Partially Verified Unverified Unverified Unverified Unverified Partially Verified | 4/10/1975 - 1/9/1987 - 1/9/1987 - 1/20/1975 - 1/20/1977 - 5/18/1972 - 6/30/1971 - 3/11/1978 - 2/3/1975 - 7/6/1979 - 3/24/1970 - 9/27/1971 - 1/6/1983 - 7/2/1970 - 4/2/1970 - |

| 16-13-101-002-0000 | 3037 W MADISON ST | Owned by City | - | B3-3 | 28 EAST GARFIELD PARK | Unverified | - |
|------------------------------------------|-------------------------------------------|--------------------------------|---|--------------|------------------------|--------------------------|--------------|
| 16-13-326-032-0000 | 1138 S WHIPPLE ST | Owned by City | - | RT-4 | 28 NORTH LAWNDALE | Partially Verified | 8/23/1977 - |
| 16-15-114-027-0000 | 4516 W JACKSON BLVD | Owned by City | - | RT-4 | 28 WEST GARFIELD PARK | Unverified | - |
| 16-13-404-007-0000 | 2741 W FLOURNOY ST | Owned by City | - | RT-4 | 28 EAST GARFIELD PARK | Partially Verified | 12/28/1979 - |
| 16-13-404-029-0000 | 2734 W LEXINGTON ST | Owned by City | - | RT-4 | 28 EAST GARFIELD PARK | Partially Verified | 5/9/1978 - |
| 16-13-318-016-0000 | 2921 W ARTHINGTON ST | Owned by City | - | RT-4 | 28 EAST GARFIELD PARK | Partially Verified | 5/2/1978 - |
| 16-09-215-003-0000 | 610 N CICERO AVE | Owned by City | - | B3-1 | 28 AUSTIN | Unverified | = = |
| 16-13-309-048-0000 | 3020 W POLK ST | Owned by City | - | RT-4 | 28 EAST GARFIELD PARK | Partially Verified | 7/27/1973 - |
| 16-14-101-026-0000 | 24 S HAMLIN BLVD | Owned by City | - | RM-5 | 28 WEST GARFIELD PARK | Partially Verified | 11/9/1989 - |
| 16-15-131-017-0000 | 508 S KILBOURN AVE | Owned by City | _ | RT-4 | 28 WEST GARFIELD PARK | Partially Verified | 3/19/1987 - |
| 16-09-413-020-0000 | 174 N LEAMINGTON AVE | Owned by City | _ | RS-3 | 28 AUSTIN | Partially Verified | 3,13,130, |
| 16-15-205-017-0000 | 4209 W MONROE ST | Owned by City | | RT-4 | 28 WEST GARFIELD PARK | Partially Verified | 9/16/1987 - |
| 16-15-110-003-0000 | 4506 W ADAMS ST | Owned by City | _ | RT-4 | 28 WEST GARFIELD PARK | Partially Verified | 10/9/2003 - |
| | | | - | B3-3 | | | |
| 16-13-129-035-0000 | 3128 W HARRISON ST | Owned by City | - | | 28 EAST GARFIELD PARK | Partially Verified | 6/30/1971 - |
| 16-13-326-009-0000 | 1123 S ALBANY AVE | Owned by City | - | RT-4 | 28 NORTH LAWNDALE | Unverified | - |
| 16-15-223-004-0000 | 4049 W GLADYS AVE | Owned by City | - | RT-4 | 28 WEST GARFIELD PARK | Partially Verified | 10/3/1973 - |
| 16-13-112-017-0000 | 202 S TROY ST | Owned by City | - | RM-5 | 28 EAST GARFIELD PARK | Partially Verified | 1/24/1969 - |
| 16-14-111-002-0000 | 3853 W GLADYS AVE | Owned by City | - | RM-5 | 28 WEST GARFIELD PARK | Unverified | - |
| 16-15-227-002-0000 | 4057 W VAN BUREN ST | Owned by City | - | RT-4 | 28 WEST GARFIELD PARK | Partially Verified | 2/22/1977 - |
| 16-09-223-041-0000 | 514 N CICERO AVE | Owned by City | - | C2-1 | 28 AUSTIN | Unverified | - |
| 16-10-102-037-0000 | 4700 W HURON ST | Owned by City | - | RS-3 | 28 AUSTIN | Unverified | - |
| 16-15-223-017-0000 | 4015 W GLADYS AVE | Owned by City | - | RT-4 | 28 WEST GARFIELD PARK | Unverified | = = |
| 16-14-219-012-0000 | 318 S CHRISTIANA AVE | Owned by City | - | C2-3 | 28 EAST GARFIELD PARK | Partially Verified | 7/6/1976 - |
| 16-09-412-012-0000 | 215 N LA CROSSE AVE | Owned by City | - | RT-4 | 28 AUSTIN | Unverified | = = |
| 16-09-421-016-0000 | 128 N LECLAIRE AVE | Owned by City | - | RT-4 | 28 AUSTIN | Partially Verified | - |
| 16-13-323-013-0000 | 2828 W FILLMORE ST | Owned by City | - | RT-4 | 28 NORTH LAWNDALE | Partially Verified | 12/29/1975 - |
| 16-09-316-039-0000 | 5414 W WASHINGTON BLVD | Owned by City | - | RS-3 | 28 AUSTIN | Partially Verified | - |
| 16-10-310-017-0000 | 4508 W FULTON ST | Owned by City | _ | M1-2 | 28 WEST GARFIELD PARK | Unverified | _ |
| 16-09-229-037-0000 | 442 N CICERO AVE | Owned by City | | C1-1 | 28 AUSTIN | Unverified | |
| 16-15-113-020-0000 | 4630 W GLADYS AVE | Owned by City | _ | POS-2 | 28 AUSTIN | Partially Verified | |
| | | | - | RT-4 | | | 11/14/1006 |
| 16-15-203-017-0000 | 4056 W MONROE ST | Owned by City | - | | 28 WEST GARFIELD PARK | Partially Verified | 11/14/1986 - |
| 16-15-206-022-0000 | 4103 W MONROE ST | Owned by City | - | RT-4 | 28 WEST GARFIELD PARK | Unverified | |
| 16-15-220-038-0000 | 4316 W VAN BUREN ST | Owned by City | - | RT-4 | 28 WEST GARFIELD PARK | Partially Verified | 6/16/1986 - |
| 16-15-213-025-0000 | 4222 W JACKSON BLVD | Owned by City | - | RT-4 | 28 WEST GARFIELD PARK | Partially Verified | 3/1/1973 - |
| 16-15-227-007-0000 | 4045 W VAN BUREN ST | Owned by City | - | RT-4 | 28 WEST GARFIELD PARK | Partially Verified | 4/21/1982 - |
| 16-13-101-015-0000 | 29 S ALBANY AVE | Owned by City | - | RT-4 | 28 EAST GARFIELD PARK | Partially Verified | 1/27/1976 - |
| 16-13-100-039-0000 | 3124 W MONROE ST | Owned by City | - | RM-5 | 28 EAST GARFIELD PARK | Partially Verified | 5/5/1983 - |
| 16-15-221-041-0000 | 4200 W VAN BUREN ST | Owned by City | - | RT-4 | 28 WEST GARFIELD PARK | Unverified | - |
| 16-13-102-038-0000 | 3041 W FIFTH AVE | Owned by City | _ | C1-2 | 28 EAST GARFIELD PARK | Partially Verified | 3/1/1973 - |
| 16-13-404-001-0000 | 701 S CALIFORNIA AVE | Owned by City | | B3-2 | 28 EAST GARFIELD PARK | Partially Verified | 9/28/1977 - |
| 16-10-103-019-0000 | 4609 W SUPERIOR ST | Owned by City | _ | M1-1 | 28 AUSTIN | Unverified | -,, |
| 16-15-113-011-0000 | 4627 W JACKSON BLVD | Owned by City | | RS-3 | 28 AUSTIN | Partially Verified | |
| | 3122 W FIFTH AVE | | - | C1-3 | | | 8/23/1977 - |
| 16-13-107-042-0000 | | Owned by City | - | | 28 EAST GARFIELD PARK | Partially Verified | |
| 16-13-129-033-0000 | 3132 W HARRISON ST | Owned by City | - | B3-3 | 28 EAST GARFIELD PARK | Partially Verified | 6/30/1971 - |
| 16-15-219-009-0000 | 4033 W JACKSON BLVD | Owned by City | - | RT-4 | 28 WEST GARFIELD PARK | Unverified | - |
| 16-15-203-018-0000 | 4054 W MONROE ST | Owned by City | - | RT-4 | 28 WEST GARFIELD PARK | Partially Verified | - |
| 16-13-326-040-0000 | 3044 W ROOSEVELT RD | Owned by City | - | C1-3 | 28 NORTH LAWNDALE | Partially Verified | 10/10/1974 - |
| 16-14-103-017-0000 | 3854 W WILCOX ST | Owned by City | - | RM-5 | 28 WEST GARFIELD PARK | Partially Verified | 7/6/1976 - |
| 16-13-129-043-0000 | 3104 W HARRISON ST | Owned by City | - | B3-3 | 28 EAST GARFIELD PARK | Partially Verified | 6/30/1971 - |
| 16-15-223-008-0000 | 4039 W GLADYS AVE | Owned by City | - | RT-4 | 28 WEST GARFIELD PARK | Unverified | - |
| 16-13-412-027-0000 | 2701 W POLK ST | Owned by City | - | M1-2 | 28 EAST GARFIELD PARK | Partially Verified | 2/28/1978 - |
| 16-15-210-005-0000 | 4145 W WILCOX ST | Owned by City | - | RT-4 | 28 WEST GARFIELD PARK | Unverified | - |
| 16-09-229-035-0000 | 446 N CICERO AVE | Owned by City | _ | C2-1 | 28 AUSTIN | Unverified | _ |
| 16-13-327-016-0000 | 1141 S WHIPPLE ST | Owned by City | _ | RT-4 | 28 NORTH LAWNDALE | Partially Verified | 11/21/1985 - |
| 16-13-101-001-0000 | 3039 W MADISON ST | Owned by City | | B3-3 | 28 EAST GARFIELD PARK | Unverified | 11/21/1303 |
| | | | _ | PD 30 | 28 NEAR WEST SIDE | | |
| 17-19-213-017-0000 | 1815 W HASTINGS ST | Owned by City | - | | | Partially Verified | 4/22/4000 |
| 16-15-211-013-0000 | 4029 W WILCOX ST | Owned by City | - | RT-4 | 28 WEST GARFIELD PARK | Partially Verified | 1/22/1980 - |
| 16-14-222-002-0000 | 3321 W GLADYS AVE | Owned by City | - | RM-5 | 28 EAST GARFIELD PARK | Unverified | |
| 16-14-112-001-0000 | 3953 W VAN BUREN ST | Owned by City | - | RM-5 | 28 WEST GARFIELD PARK | Partially Verified | 3/26/1974 - |
| 16-13-129-029-0000 | 3142 W HARRISON ST | Owned by City | - | B3-3 | 28 EAST GARFIELD PARK | Partially Verified | 6/30/1971 - |
| 16-16-208-020-0000 | 5821 W ADAMS BLVD | Owned by City | - | POS-1 | 29 AUSTIN | Unverified | - |
| 16-16-221-073-0000 | 508 S CICERO AVE | Owned by City | - | B3-2 | 29 AUSTIN | Verified | 11/14/2001 - |
| 16-05-427-014-0000 | 5846 W CHICAGO AVE | Owned by City | - | B3-2 | 29 AUSTIN | Verified | 1/27/1999 - |
| 16-08-401-021-0000 | 316 N MAYFIELD AVE | Owned by City | - | RS-3 | 29 AUSTIN | Partially Verified | - |
| 16-16-220-002-0000 | 4945 W VAN BUREN ST | Owned by City | - | RS-3 | 29 AUSTIN | Unverified | = = |
| 16-05-228-015-0000 | 5746 W DIVISION ST | Owned by City | - | C1-1 | 29 AUSTIN | Unverified | |
| 16-08-420-024-0000 | 5822 W MADISON ST | Owned by City | _ | PD 828 | 29 AUSTIN | Unverified | - |
| 16-16-215-079-1003 | 4923 W JACKSON BLVD | Owned by City | _ | RT-4 | 29 AUSTIN | Verified | 3/14/2013 - |
| 16-16-107-031-0000 | 5309 W ADAMS ST | Owned by City | | RS-3 | 29 AUSTIN | Unverified | |
| 16-16-108-010-0000 | 5235 W ADAMS ST | Owned by City | _ | RS-3 | 29 AUSTIN | Unverified | |
| 16-08-405-001-0000 | 5637 W LAKE ST | Owned by City | | B3-2 | 29 AUSTIN | Unverified | |
| 16-08-405-001-0000 | 116 N WALLER AVE | Owned by City | - | RT-4 | 29 AUSTIN 29 AUSTIN | Unverified | _ |
| | | | - | | | | - |
| 16-16-220-011-0000 16-16-221-010-0000 | 4923 W VAN BUREN ST 5070 W HARRISON ST | Owned by City Owned by City | | RS-3 M1-2 | 29 AUSTIN 29 AUSTIN | Unverified Unverified | - |
| | | | - | | | | - |
| 16-16-215-057-0000 | 4852 W GLADYS AVE | Owned by City | - | RS-3 | 29 AUSTIN | Unverified | 0.000.000 |
| 16-05-405-015-0000 | 1107 N MASSASOIT AVE | Owned by City | - | RS-3 | 29 AUSTIN | Verified | 9/25/1996 - |
| 16-05-426-032-0000 | 5930 W CHICAGO AVE | Owned by City | - | C2-2 | 29 AUSTIN | Unverified | - |
| 16-08-405-002-0000 | 5631 W LAKE ST | Owned by City | - | B3-2 | 29 AUSTIN | Unverified | - |
| 16-05-406-015-0000 | 1127 N WALLER AVE | Owned by City | - | RS-3 | 29 AUSTIN | Verified | 6/14/1984 - |
| 16-08-409-008-0000 | 219 N MENARD AVE | Owned by City | - | RS-3 | 29 AUSTIN | Verified | 2/28/1978 - |
| 16-08-410-022-0000 | 212 N PARKSIDE AVE | Owned by City | - | RS-3 | 29 AUSTIN | Verified | 9/26/1973 - |
| 16-16-215-068-0000 | 4824 W GLADYS AVE | Owned by City | - | RS-3 | 29 AUSTIN | Unverified | |
| 16-16-219-034-0000 | 4821 W GLADYS AVE | Owned by City | - | RS-3 | 29 AUSTIN | Unverified | - |
| 16-09-314-019-0000 | 150 N PINE AVE | Owned by City | - | RS-3 | 29 AUSTIN | Unverified | _ |
| 16-08-225-019-0000 | 5800 W LAKE ST | Owned by City | _ | B3-3 | 29 AUSTIN | Unverified | _ |
| 16-05-426-033-0000 | 5928 W CHICAGO AVE | Owned by City | _ | C2-2 | 29 AUSTIN | Verified | 12/17/1981 - |
| 16-16-220-024-0000 | 4825 W VAN BUREN ST | Owned by City | _ | RS-3 | 29 AUSTIN | Verified | 12/20/2017 - |
| 16-16-215-079-1002 | 4923 W JACKSON BLVD | Owned by City | _ | RT-4 | 29 AUSTIN | Verified | 11/15/2011 - |
| | | | - | | | | 11/15/2011 - |
| 16-08-201-005-0000 | 5835 W CHICAGO AVE | Owned by City | | B3-2 | 29 AUSTIN | Unverified | - |
| 16-08-405-003-0000 | 339 N PARKSIDE AVE | Owned by City | - | B3-2 | 29 AUSTIN | Unverified | - |
| 16-16-308-052-0000 | 756 S LARAMIE AVE | Owned by City | - | RS-3 | 29 AUSTIN | Unverified | - |
| 16-16-104-036-0000 | 5301 W MONROE ST | Owned by City | - | RS-3 | 29 AUSTIN | Unverified | - |
| 16-16-106-042-0000 | 5514 W QUINCY ST | Owned by City | - | RS-3 | 29 AUSTIN | Unverified | - |
| 16-05-429-033-0000 | 5704 W CHICAGO AVE | Owned by City | - | B3-2 | 29 AUSTIN | Unverified | - |
| 16-08-201-006-0000 | 5831 W CHICAGO AVE | Owned by City | - | B3-2 | 29 AUSTIN | Unverified | - |
| 16-08-215-009-0000 | 629 N PARKSIDE AVE | Owned by City | - | RT-4 | 29 AUSTIN | Unverified | - |
| 16-17-413-013-0000 | 5736 W ROOSEVELT RD | Owned by City | - | M2-2 | 29 AUSTIN | Verified | 12/14/1998 - |
| 16-16-221-078-0000 | 520 S CICERO AVE | Owned by City | - | B3-2 | 29 AUSTIN | Unverified | |
| 16-16-221-074-0000 | 510 S CICERO AVE | Owned by City | - | B3-2 | 29 AUSTIN | Verified | 10/12/1982 - |
| 16-08-206-016-0000 | 734 N PARKSIDE AVE | Owned by City | - | RT-4 | 29 AUSTIN | Unverified | - |
| 16-08-215-013-0000 | 613 N PARKSIDE AVE | Owned by City | - | RT-4 | 29 AUSTIN | Unverified | |
| | | | | | | | |

| 16-09-318-010-0000 | | | | | | |
|---------------------------------------------------------------------------------------------------------------------------------------------------------------------------------------------------------------------------------------------------------------------------------------------------------------------------------------------------------------------------------------------------------------------------------------------------------------------------------------------------------------------------------------------------------------------------------------------------------------------------------------------------------------------------------------------------------------------------------------------------------------------------------------------------------------------------------------------------------------------------------------------------------------------------------------------------------------------------------------------------------------------------------------------------------------------------------------------------------------------------------------------------------------------------------------------------------------------------------------------------------------------------------------------------------------------------------------------------------------------------------------------------------------------------------------------------------------------------------------------------------------------------------------------------------------------------------------------------------------------------------------------------------------------------------------------------------------------------------------------------------------------------------------------------------------------------------------------------------------------------------------------------------------------|--------------------------------------------------------------------------------------------------------------------------------------------------------------------------------------------------------------------------------------------------------------------------------------------------------------------------------------------------------------------------------------------------------------------------------------------------------------------------------------------------------------------------------------------------------------------------------------------------------------------------------------------------------------------------------------------------------------------------------------------------------------------------------------------------------------------------------------------------------------------------------------------------------------------------------------------------------------------------------------------------------------------------------------------------------------------------------------------------------------------------------------------------------------------------------------------------------------------------------------------------------------------------------------------------------------------------------------------------------------------------------------------------------------------------------------------------------------------------------------------------------------------------------------------------------------------------------------------------------------------------------------------------------------------------------------------------------------------------------------------------------------------------------------------------------------------------------------------------------------------------------------------------------------------------------------------------------------------------------------------------------------------------------------------------------------------------------------------------------------------------------|-----------------------------------------------------------------------------------------------------------------------------------------------------------------------------------------------------------------------------------------------------------------------------------------------------------------------------------------------------------------------------------------------------------------------------------------------------------------------------------------------------------------------------------------------------------------------------------------------------------------------------------------------------------------------------------------------------------------------------------------------------------------------------------------------------------------------------------------------------------------------------------------------------------------------------------------------------------------------------------------------------------------------------------------------------------------------------------------------------------------------------------------------------------------------------------------------------------------------------------------------------------------------------------------------------------------------------------------------------------------------------------------------------------------------------------------------------------------|---------------------------------------------------------------------------------------------------------------------------------------------------------------------------------------------------------------------------------------------------------------------------------------------------------|--------------------------------------------------------------------------------------------------------------------------------------------------------------------------------------------------------------------------------------------------------------------------------------------------------------------------------------------------------------------------------------------------------------------------------------------------------------------------------------------------------------------------------------------------------------------------------------------------------------------------------------------------------------------------------------------------------------------------------------------------------------------------------------------------------------------------------------------------------------------------------------------------------------------------------------------------------------------------------------------------------------------------------------------------------------------------------------------------------------------------------------------------------------------------------------------------------------------------------------------------------------------------------------------------------------------------------------------------------------------------------------------------------------------------------------------------------------------------------------------------------------------------------------------------------------------------------------------------------------------------------------------------------------------------------------------------------------------------------------------------------------------------------------------------------------------------------------------------------------------------------------------------------------------------------------------------------------------------------------------------------------------------------------------------------------------------------------------------------------------------------|--------------------------------------------------------------------------------------------------------------------------------------------------------------------------------------------------------------------------------------------------------------------------------------------------------------------------------------------------------------------------------------------------------------------------------------------------------------------------------------------------------------------------------------------------------------------------------------------------------------------------------------------------------------------------------------------------------------------------------------------------------------------------------------------------------------------------------------------------------------------------------------------------------------------------------------------------------------------------------------------------------------------------------------------------------------------------------------------------------------------------------------------------------------------------------------------------------------------------------------------------------------------------------------------------------------------------------------------------------------------------------------------------------------------------------------------------------------------------------------------------------------------------------------------------------------------------------------------------------------------------------------------------------------------------------------------------------------------------------------------------------------------------------------------------------------------------------------------------------------------------------------------------------------------------------------------------------------------------------------------------------------------------------------------------------------------------------------------------------------------------------|----------------------------------------------------------|
| | 48 N PINE AVE | Owned by City - | RT-4 | 29 AUSTIN | Unverified - | - |
| 16-05-426-034-0000 | 5926 W CHICAGO AVE | Owned by City - | C2-2 | 29 AUSTIN | Verified | 12/17/1981 - |
| 16-08-421-022-0000 | 5728 W MADISON ST | Owned by City - | PD 828 | 29 AUSTIN | Unverified - | - |
| 16-08-405-030-0000 | 327 N PARKSIDE AVE | Owned by City - | RS-3 | 29 AUSTIN | Unverified - | - |
| 16-16-114-028-0000 | 5524 W VAN BUREN ST | Owned by City - | RT-4 | 29 AUSTIN | Unverified - | = |
| 16-08-422-026-0000 | 5666 W MADISON ST | Owned by City - | PD 828 | 29 AUSTIN | Unverified - | - |
| 16-08-422-036-0000 | 5678 W MADISON ST | Owned by City - | PD 828 | 29 AUSTIN | Unverified - | = |
| 16-09-314-016-0000 | 158 N PINE AVE | Owned by City - | RT-4 | 29 AUSTIN | Unverified - | - |
| 16-09-314-012-0000 | 5517 W WEST END AVE | Owned by City - | RT-4 | 29 AUSTIN | Unverified - | - |
| 16-05-401-021-0000 | 1150 N MAYFIELD AVE | Owned by City - | RS-3 | 29 AUSTIN | Unverified - | _ |
| 13-32-309-022-0000 | 1738 N MERRIMAC AVE | Owned by City - | RS-3 | 29 AUSTIN | Unverified - | _ |
| 16-16-221-079-0000 | 522 S CICERO AVE | Owned by City - | B3-2 | 29 AUSTIN | Partially Verified - | _ |
| 16-08-415-048-1001 | 132 N WALLER AVE | Owned by City - | RT-4 | 29 AUSTIN | Unverified - | _ |
| 16-16-108-034-0000 | 204 S LARAMIE AVE | Owned by City - | B3-2 | 29 AUSTIN | Partially Verified | 3/12/1982 - |
| 16-16-220-077-0000 | 422 S CICERO AVE | Owned by City - | B3-2 | 29 AUSTIN | Unverified - | -,, |
| 16-08-421-021-0000 | 5730 W MADISON ST | Owned by City - | PD 828 | 29 AUSTIN | Unverified - | _ |
| 16-17-409-018-0000 | 1114 S MASON AVE | Owned by City - | RS-3 | 29 AUSTIN | Unverified - | _ |
| 16-08-421-023-0000 | 5722 W MADISON ST | Owned by City - | PD 828 | 29 AUSTIN | Unverified - | _ |
| 16-09-319-013-0000 | 27 N PINE AVE | Owned by City - | RS-3 | 29 AUSTIN | Unverified - | _ |
| 16-08-422-023-0000 | 5672 W MADISON ST | Owned by City - | PD 828 | 29 AUSTIN | Unverified - | _ |
| 16-16-120-002-0000 | 515 S CENTRAL AVE | Owned by City - | RT-4 | 29 AUSTIN | Partially Verified | 1/14/1986 - |
| 16-16-221-076-0000 | 512 S CICERO AVE | Owned by City - | B3-2 | 29 AUSTIN | Partially Verified | 3/18/1981 - |
| 16-16-303-042-0000 | 5555 W LEXINGTON ST | Owned by City - | M1-2 | 29 AUSTIN | Unverified - | 3/10/1301 |
| 16-08-422-025-0000 | 5668 W MADISON ST | Owned by City - | PD 828 | 29 AUSTIN | Unverified - | |
| 16-08-214-015-0000 | 627 N WALLER AVE | Owned by City - | RS-3 | 29 AUSTIN | Unverified - | _ |
| 16-16-100-030-0000 | 5534 W MONROE ST | Owned by City - | RS-3 | 29 AUSTIN | Unverified - | _ |
| 16-16-122-026-0000 | 5210 W HARRISON ST | | RS-3 | 29 AUSTIN | Partially Verified | 4/15/1915 - |
| 16-08-420-046-0000 | 5810 W MADISON ST | Owned by City - Owned by City - | PD 828 | 29 AUSTIN | Unverified - | 4/13/1913 - |
| | 5423 W HARRISON ST | | | | | 4/12/1976 - |
| 16-16-301-008-0000 | | Owned by city | C1-2 | 29 AUSTIN | Partially Verified | |
| 16-08-420-047-0000 | 5800 W MADISON ST | Owned by City - | PD 828 | 29 AUSTIN | Partially Verified Partially Verified - | 12/21/2006 - |
| 16-08-416-034-0000 16-08-420-025-0000 | 5677 W WEST END AVE 5812 W MADISON ST | Owned by City - Owned by City - | RT-4 PD 828 | 29 AUSTIN 29 AUSTIN | Partially Verified - Unverified - | - |
| | | | | | | - |
| 16-08-422-024-0000 | 5670 W MADISON ST | Owned by City - | PD 828 | 29 AUSTIN | Unverified - | = |
| 16-05-401-020-0000 | 1152 N MAYFIELD AVE | Owned by City - | RS-3 | 29 AUSTIN | Unverified - | - |
| 16-02-315-030-0000 | 5942 W CORTLAND ST | Owned by City - | RS-3 | 29 AUSTIN | Unverified - | - |
| 13-21-215-040-0000 | 3804 N CICERO AVE | Owned by City - | B3-1 | 30 PORTAGE PARK | Unverified - | - |
| 13-21-231-027-0000 | 3624 N CICERO AVE | Owned by City - | B3-1 | 30 PORTAGE PARK | Unverified - | - |
| 13-26-123-012-0000 | 2829 N PULASKI RD | Owned by City - | M1-1 | 30 AVONDALE | Unverified - | - |
| 13-21-215-041-0000 | 3800 N CICERO AVE | Owned by City - | B3-1 | 30 PORTAGE PARK | Unverified - | - |
| 13-22-320-047-0000 | 3200 N KILPATRICK AVE | Owned by City - | M1-1 | 30 PORTAGE PARK | Unverified - | - |
| 13-23-303-011-0000 | 3540 N AVONDALE AVE | Owned by City - | RS-3 | 30 AVONDALE | Unverified - | - |
| 13-23-303-010-0000 | 3546 N AVONDALE AVE | Owned by City - | RS-3 | 30 AVONDALE | Unverified - | - |
| 13-22-422-014-0000 | 3345 N KEDVALE AVE | Owned by City - | RS-3 | 30 IRVING PARK | Verified | 4/22/2014 - |
| 13-22-114-009-0000 | 3705 N CICERO AVE | Owned by City - | B3-1 | 30 PORTAGE PARK | Unverified - | = |
| 13-22-114-011-0000 | 4750 W WAVELAND AVE | Owned by City - | B3-1 | 30 PORTAGE PARK | Unverified - | - |
| 13-29-207-045-0000 | 3145 N PARKSIDE AVE | Owned by City - | B1-1 | 31 BELMONT CRAGIN | Unverified - | - |
| 14-30-302-008-0000 | 2762 N CLYBOURN AVE | Owned by City - | PD 728 | 32 LINCOLN PARK | Unverified - | - |
| 17-20-302-005-0000 | 1719 N ASHLAND AVE | Owned by City Y | M1-2 | 32 WEST TOWN | Partially Verified - | - |
| 17-20-302-001-0000 | 1715 N ASHLAND AVE | Owned by City Y | M1-2 | 32 WEST TOWN | Partially Verified - | - |
| 13-26-408-031-0000 | 2603 N MILWAUKEE AVE | Owned by City - | B3-3 | 32 LOGAN SQUARE | Unverified - | - |
| 14-29-311-001-0000 | 2533 N ASHLAND AVE | Owned by City - | B3-2 | 32 LINCOLN PARK | Unverified - | - |
| 17-20-302-043-0000 | 1717 N ASHLAND AVE | Owned by City Y | M1-2 | 32 WEST TOWN | Partially Verified - | - |
| 13-25-314-057-0000 | 3131 W LOGAN BLVD | Owned by City - | B3-3 | 32 LOGAN SQUARE | Verified | 6/18/2008 - |
| 13-25-314-058-0000 | 2550 N MILWAUKEE AVE | Owned by City - | B3-3 | 32 LOGAN SQUARE | Partially Verified - | - |
| | | | | | | |
| 14-31-112-001-0000 | 2346 W PALMER ST | Owned by City - | RT-4 | 32 LOGAN SQUARE | Partially Verified - | - |
| 14-31-112-001-0000 | 2346 W PALMER ST | | | | | - |
| 14-31-112-001-0000 13-24-402-002-0000 | | Owned by City - | RT-4 POS-1 RS-3 | 32 LOGAN SQUARE 33 AVONDALE 33 AVONDALE | Unverified - | - - - |
| 14-31-112-001-0000 13-24-402-002-0000 16-12-111-008-0000 | 2346 W PALMER ST 2554 W BELMONT AVE 3012 N ALBANY AVE | Owned by City - Owned by City - | POS-1 RS-3 | 33 AVONDALE 33 AVONDALE | Unverified - Unverified - | - - - |
| 14-31-112-001-0000 13-24-402-002-0000 | 2346 W PALMER ST 2554 W BELMONT AVE | Owned by City - Owned by City - Owned by City - | POS-1 RS-3 RM-5 | 33 AVONDALE 33 AVONDALE 33 ALBANY PARK | Unverified - | - - - |
| 14-31-112-001-0000 13-24-402-002-0000 16-12-111-008-0000 13-12-316-033-0000 | 2346 W PALMER ST 2554 W BELMONT AVE 3012 N ALBANY AVE 4815 N SACRAMENTO AVE 915 W 120TH ST | Owned by City - Owned by City - Owned by City - Owned by City - | POS-1 RS-3 RM-5 PMD 10 | 33 AVONDALE 33 AVONDALE 33 ALBANY PARK 34 WEST PULLMAN | Unverified - Unverified - Unverified - Unverified - | - - - - |
| 14-31-112-001-0000 13-24-402-002-0000 16-12-111-008-0000 13-12-316-033-0000 25-29-203-002-0000 | 2346 W PALMER ST 2554 W BELMONT AVE 3012 N ALBANY AVE 4815 N SACRAMENTO AVE | Owned by City - | POS-1 RS-3 RM-5 | 33 AVONDALE 33 AVONDALE 33 ALBANY PARK | Unverified - Unverified - Unverified - | - - - - 5/7/1984 - |
| 14-31-112-001-0000 13-24-402-002-0000 16-12-111-008-0000 13-12-316-033-0000 25-29-203-002-0000 25-29-209-047-0000 | 2346 W PALMER ST 2554 W BELMONT AVE 3012 N ALBANY AVE 4815 N SACRAMENTO AVE 915 W 120TH ST 12130 5 GREEN ST 11934 S UNION AVE | Owned by City - | POS-1 RS-3 RM-5 PMD 10 PMD 10 | 33 AVONDALE 33 AVONDALE 33 ALBANY PARK 34 WEST PULLMAN 34 WEST PULLMAN | Unverified - Unverified - Unverified - Unverified - Unverified - Verified | 5/7/1984 - |
| 14-31-112-001-0000 13-24-402-002-0000 16-12-111-008-0000 13-12-316-033-0000 25-29-203-002-0000 25-29-209-047-0000 25-28-101-033-0000 | 2346 W PALMER ST 2554 W BELMONT AVE 3012 N ALBANY AVE 4815 N SACRAMENTO AVE 915 W 120TH ST 12130 S GREEN ST | Owned by City - | POS-1 RS-3 RM-5 PMD 10 PMD 10 RS-3 | 33 AVONDALE 33 AVONDALE 33 ALBANY PARK 34 WEST PULLMAN 34 WEST PULLMAN 34 WEST PULLMAN | Unverified - Unverified - Unverified - Unverified - Unverified - | 5/7/1984 - - 11/30/1982 - |
| 14-31-112-001-0000 13-24-402-002-0000 16-12-111-008-0000 13-12-316-033-0000 25-29-203-002-0000 25-29-209-047-0000 25-28-101-033-0000 25-16-206-036-0000 | 2346 W PALMER ST 2554 W BELMONT AVE 3012 N ALBANY AVE 4815 N SACRAMENTO AVE 915 W 120TH ST 12130 S GREEN ST 11934 S UNION AVE 334 W 104TH PL | Owned by City | POS-1 RS-3 RM-5 PMD 10 PMD 10 RS-3 RS-2 | 33 AVONDALE 33 AVONDALE 33 ALBANY PARK 34 WEST PULLMAN 34 WEST PULLMAN 34 WEST PULLMAN 34 WEST PULLMAN | Unverified - Unverified - Unverified - Unverified - Unverified - Verified Partially Verified - | - |
| 1431-112-001-0000 13-24-402-002-0000 16-12-111-008-0000 13-12-316-033-0000 25-29-209-047-0000 25-28-101-033-0000 25-16-206-036-0000 25-21-426-001-0000 | 2346 W PALMER ST 2554 W BELMONT AVE 3012 N ALBANY AVE 4815 N SACRAMENTO AVE 915 W 120TH ST 12130 5 GREEN ST 11934 S UNION AVE 334 W 104TH PL 147 W 118TH ST 12137 5 HALSTED ST | Owned by City - Owned by City Y Owned by City Y | POS-1 RS-3 RM-5 PMD 10 PMD 10 RS-3 RS-2 RS-3 | 33 AVONDALE 33 AVONDALE 33 ALBANY PARK 34 WEST PULLMAN | Unverified - Unverified - Unverified - Unverified - Unverified - Verified - Verified - Verified - Verified - Verified - Verified - | - 11/30/1982 - 7/10/2002 - |
| 14-31-112-001-0000 13-24-402-002-0000 16-12-111-108-0000 13-12-316-033-0000 25-29-203-002-0000 25-29-203-002-0000 25-28-101-033-0000 25-16-206-036-0000 25-21-16-015-0000 25-21-16-015-0000 | 2346 W PALMER ST 2554 W BELMONT AVE 3012 N ALBANY AVE 4815 N SACRAMENTO AVE 915 W 120TH ST 12130 S GREEN ST 11934 S UNION AVE 334 W 104TH PL 147 W 118TH ST 12137 S HALSTED ST 11119 S ASHLAND AVE | Owned by City | POS-1 RS-3 RM-5 PMD 10 PMD 10 RS-3 RS-2 RS-3 C1-1 RT-4 | 33 AVONDALE 33 AVONDALE 33 ALBANY PARK 34 WEST PULLMAN 34 WEST PULLMAN 34 WEST PULLMAN 34 ROSELAND 34 WEST PULLMAN 34 WORGAN PARK | Unverified - Unverified - Unverified - Unverified - Unverified - Verified Partially Verified Verified Verified Verified Verified | 11/30/1982 - 7/10/2002 - 6/2/2010 - |
| 1431-112-001-0000 13-24-402-002-0000 16-12-111-008-0000 13-12-316-033-0000 25-29-203-002-0000 25-28-101-033-0000 25-16-206-036-0000 25-28-116-015-0000 25-28-116-015-0000 25-21-204-007-0000 25-21-204-007-0000 | 2346 W PALMER ST 2554 W BELMONT AVE 3012 N ALBANY AVE 4815 N SACRAMENTO AVE 915 W 120TH ST 12130 S GREEN ST 11934 S UNION AVE 334 W 104TH PL 147 W 118TH ST 12137 S HALSTED ST 11119 S ASHLAND AVE 321 W 111TH PL | Owned by City | POS-1 RS-3 RM-5 PMD 10 PMD 10 RS-3 RS-2 RS-3 C1-1 RT-4 | 33 AVONDALE 33 AVONDALE 33 ALBANY PARK 34 WEST PULLMAN 34 WEST PULLMAN 34 WEST PULLMAN 34 ROSELAND 34 WEST PULLMAN 34 WEST PULLMAN 34 WEST PULLMAN 34 WEST PULLMAN 34 MOSEAAN PARK 34 ROSELAND | Unverified - Unverified - Unverified - Unverified - Unverified - Verified - Verified - Verified Verified Verified Verified Verified Verified | - 11/30/1982 - 7/10/2002 - |
| 14-31-112-001-0000 13-24-402-002-0000 13-12-402-002-0000 13-12-316-033-0000 25-29-203-002-0000 25-29-203-047-0000 25-28-101-033-0000 25-16-206-036-0000 25-28-116-015-0000 25-28-116-015-0000 25-28-116-015-0000 25-29-204-007-0000 25-29-204-007-0000 25-29-204-007-0000 | 2346 W PALMER ST 2554 W BELMONT AVE 3012 N A LBANY AVE 4815 N SACRAMENTO AVE 915 W 120TH ST 12130 5 GREEN ST 11934 S UNION AVE 334 W 104TH PL 147 W 118TH ST 12137 5 HALSTED ST 11119 5 ASHLAND AVE 321 W 111TH PL 850 W 122ND ST | Owned by City | POS-1 RS-3 RM-5 PMD 10 PMD 10 RS-3 RS-2 RS-3 C1-1 RT-4 RS-3 PMD 10 | 33 AVONDALE 33 AVONDALE 33 ALBANY PARK 34 WEST PULLMAN | Unverified - Unverified - Unverified - Unverified - Unverified - Verified Partially Verified Verified Verified Verified Verified | 11/30/1982 - 7/10/2002 - 6/2/2010 - |
| 14-31-112-001-0000 13-24-402-002-0000 13-12-402-002-0000 13-12-316-033-0000 25-29-203-002-0000 25-29-209-047-0000 25-18-101-033-0000 25-14-26-001-0000 25-21-16-015-0000 25-19-204-007-0000 25-21-204-007-0000 25-29-209-036-0000 25-16-423-021-0000 | 2346 W PALMER ST 2554 W BELMONT AVE 3012 N ALBANY AVE 4815 N SACRAMENTO AVE 915 W 120TH ST 12130 S GREEN ST 11934 S UNION AVE 334 W 104TH PL 147 W 118TH ST 12137 5 HALSTED ST 11119 S ASHLAND AVE 321 W 111TH PL 850 W 122ND ST 342 W 110TH PL | Owned by City | POS-1 RS-3 RM-5 PMD 10 PMD 10 RS-3 RS-2 RS-3 C1-1 RT-4 RS-3 PMD 10 RS-3 | 33 AVONDALE 33 AVONDALE 33 ALBANY PARK 34 WEST PULLMAN 34 WEST PULLMAN 34 ROSELAND 34 WEST PULLMAN 34 ROSELAND 34 WEST PULLMAN 34 WEST PULLMAN 34 WEST PULLMAN 34 WEST PULLMAN 34 MORGAN PARK 34 ROSELAND 34 WEST PULLMAN 34 ROSELAND | Unverified - Unverified - Unverified - Unverified - Unverified - Verified - Verified - Verified - Verified - Verified - Verified - Unverified - Unverified - Unverified - Unverified - | - 11/30/1982 - 7/10/2002 - 6/2/2010 - |
| 14-31-112-001-0000 13-24-402-002-0000 13-12-402-002-0000 13-12-316-033-0000 25-29-203-002-0000 25-29-203-047-0000 25-28-101-033-0000 25-16-206-036-0000 25-28-116-015-0000 25-28-116-015-0000 25-28-116-015-0000 25-29-204-007-0000 25-29-204-007-0000 25-29-204-007-0000 | 2346 W PALMER ST 2554 W BELMONT AVE 3012 N A LBANY AVE 4815 N SACRAMENTO AVE 915 W 120TH ST 12130 5 GREEN ST 11934 S UNION AVE 334 W 104TH PL 147 W 118TH ST 12137 5 HALSTED ST 11119 5 ASHLAND AVE 321 W 111TH PL 850 W 122ND ST | Owned by City | POS-1 RS-3 RM-5 PMD 10 PMD 10 RS-3 RS-2 RS-3 C1-1 RT-4 RS-3 PMD 10 | 33 AVONDALE 33 AVONDALE 33 ALBANY PARK 34 WEST PULLMAN | Unverified - Unverified - Unverified - Unverified - Unverified - Verified - | - 11/30/1982 - 7/10/2002 - 6/2/2010 - |
| 14-31-112-001-0000 13-24-402-002-0000 16-12-111-008-0000 13-12-316-033-0000 25-29-209-047-0000 25-28-101-033-0000 25-16-206-036-0000 25-28-116-015-0000 25-28-116-015-0000 25-29-209-036-0000 25-21-204-007-0000 25-21-204-007-0000 25-21-204-007-0000 25-21-204-007-0000 25-21-204-007-0000 | 2346 W PALMER ST 2554 W BELMONT AVE 3012 N ALBANY AVE 4815 N SACRAMENTO AVE 915 W 120TH ST 12130 S GREEN ST 11934 S UNION AVE 334 W 104TH PL 147 W 118TH ST 12137 S HALSTED ST 11119 S ASHLAND AVE 321 W 111TH PL 850 W 122ND ST 342 W 110TH PL | Owned by City | POS-1 RS-3 RM-5 PMD 10 PMD 10 RS-3 RS-2 RS-3 C1-1 RT-4 RS-3 PMD 10 | 33 AVONDALE 33 AVONDALE 33 ALBANY PARK 34 WEST PULLMAN 34 WEST PULLMAN 34 WEST PULLMAN 34 ROSELAND 34 WEST PULLMAN 34 WEST PULLMAN 34 WEST PULLMAN 34 MORGAN PARK 34 ROSELAND 34 WEST PULLMAN 34 ROSELAND 34 WEST PULLMAN 34 ROSELAND 34 WEST PULLMAN | Unverified - Unverified - Unverified - Unverified - Unverified - Verified - Verified - Verified - Verified - Verified - Verified - Unverified - Unverified - Unverified - Unverified - Unverified - Unverified - | - 11/30/1982 - 7/10/2002 - 6/2/2010 - |
| 14-31-112-001-0000 13-24-402-002-0000 13-12-402-002-0000 13-12-316-033-0000 25-29-203-002-0000 25-28-101-033-0000 25-28-101-033-0000 25-12-46-001-0000 25-28-116-015-0000 25-28-116-015-0000 25-28-116-015-0000 25-29-209-036-0000 25-16-423-021-0000 25-29-209-036-0000 25-16-423-021-0000 25-29-210-004-00000 25-28-110-038-0000 | 2346 W PALMER ST 2554 W BELMONT AVE 3012 N A LBANY AVE 4815 N SACRAMENTO AVE 915 W 120TH ST 12130 5 GREEN ST 11934 S UNION AVE 334 W 104TH PL 147 W 118TH ST 12137 S HALSTED ST 11119 S ASHLAND AVE 321 W 111TH PL 850 W 122ND ST 342 W 110TH PL 12111 S GREEN ST 640 W 120TH ST | Owned by City | POS-1 RS-3 RM-5 PMD 10 PMD 10 RS-3 RS-2 RS-3 C1-1 RT-4 RS-3 PMD 10 RS-3 PMD 10 RT-4 | 33 AVONDALE 33 AVONDALE 33 ALBANY PARK 34 WEST PULLMAN 34 WEST PULLMAN 34 ROSELAND 34 WEST PULLMAN 34 ROSELAND 34 WEST PULLMAN | Unverified - Unverified - Unverified - Unverified - Unverified - Verified - Unverified - | - 11/30/1982 - 7/10/2002 - 6/2/2010 - |
| 14-31-112-001-0000 13-24-402-002-0000 13-12-402-002-0000 13-12-316-033-0000 25-29-203-002-0000 25-29-209-047-0000 25-28-101-033-0000 25-14-26-001-0000 25-19-204-007-0000 25-19-204-007-0000 25-21-104-007-0000 25-29-209-036-0000 25-28-107-038-0000 25-28-107-038-0000 25-28-107-038-0000 | 2346 W PALMER ST 2554 W BELMONT AVE 3012 N ALBANY AVE 4815 N SACRAMENTO AVE 915 W 120TH ST 12130 S GREEN ST 11934 S UNION AVE 334 W 104TH PL 147 W 118TH ST 12137 S HALSTED ST 11119 S ASHLAND AVE 321 W 111TH PL 850 W 122ND ST 342 W 110TH PL 12111 S GREEN ST 640 W 120TH ST | Owned by City | POS-1 RS-3 RM-5 PMD 10 PMD 10 RS-3 RS-2 RS-3 C1-1 RT-4 RS-3 PMD 10 RS-3 PMD 10 RS-3 | 33 AVONDALE 33 AVONDALE 33 ALBANY PARK 34 WEST PULLMAN 34 WEST PULLMAN 34 ROSELAND 34 WEST PULLMAN 34 ROSELAND 34 WEST PULLMAN 34 MORGAN PARK 34 ROSELAND 34 WEST PULLMAN 34 WEST PULLMAN 34 WEST PULLMAN 34 ROSELAND 34 WEST PULLMAN | Unverified - Unverified - Unverified - Unverified - Unverified - Verified - Partially Verified - Verified - Verified - Verified - Unverified - | - 11/30/1982 - 7/10/2002 - 6/2/2010 - |
| 14-31-112-001-0000 13-24-402-002-0000 16-12-111-008-0000 13-12-316-033-0000 25-29-209-047-0000 25-28-101-033-0000 25-16-206-036-0000 25-28-116-015-0000 25-28-116-015-0000 25-29-209-036-0000 25-29-209-036-0000 25-28-102-038-0000 25-28-102-038-0000 25-28-107-030-0000 25-28-107-030-0000 | 2346 W PALMER ST 2554 W BELMONT AVE 3012 N ALBANY AVE 4815 N SACRAMENTO AVE 915 W 120TH ST 12130 5 GREEN ST 11934 S UNION AVE 334 W 104TH PL 147 W 118TH ST 12137 S HALSTEO ST 11119 S ASHLAND AVE 321 W 111TH PL 850 W 122ND ST 342 W 110TH PL 12111 5 GREEN ST 640 W 120TH ST 11198 S STEWART AVE 12020 S LOWE AVE | Owned by City | POS-1 RS-3 RM-5 PMD 10 PMD 10 RS-3 RS-2 RS-3 C1-1 RT-4 RS-3 PMD 10 RS-3 PMD 10 RT-4 RS-3 | 33 AVONDALE 33 AVONDALE 33 ALBANY PARK 34 WEST PULLMAN 34 WEST PULLMAN 34 WEST PULLMAN 34 ROSELAND 34 WEST PULLMAN 34 MORGAN PARK 34 ROSELAND 34 WEST PULLMAN | Unverified - Unverified - Unverified - Unverified - Unverified - Verified - Verified - Verified - Verified - Verified - Verified - Unverified - | - 11/30/1982 - 7/10/2002 - 6/2/2010 - |
| 14-31-112-001-0000 13-24-402-002-0000 13-12-402-002-0000 13-12-316-033-0000 25-29-203-002-0000 25-28-101-033-0000 25-12-20-047-0000 25-28-101-033-0000 25-28-116-015-0000 25-28-116-015-0000 25-28-116-015-0000 25-29-209-036-0000 25-28-101-0407-00000 25-28-101-040-00000 25-28-101-040-000000000000000000000000000000 | 2346 W PALMER ST 2554 W BELMONT AVE 3012 N ALBANY AVE 4815 N SACRAMENTO AVE 915 W 120TH ST 12130 5 GREEN ST 11934 S UNION AVE 334 W 104TH PL 147 W 118TH ST 12137 S HALSTED ST 11119 S ASHLAND AVE 321 W 111TH PL 850 W 122ND ST 342 W 110TH PL 12111 5 GREEN ST 6410 W 120TH ST 11928 S STEWART AVE 12020 S LOWE AVE | Owned by City | POS-1 RS-3 RM-5 PMD 10 PMD 10 RS-3 RS-2 RS-3 C1-1 RT-4 RS-3 PMD 10 RS-3 PMD 10 RS-3 RS-3 RS-3 | 33 AVONDALE 33 AVONDALE 33 ALBANY PARK 34 WEST PULLMAN 34 WEST PULLMAN 34 ROSELAND 34 WEST PULLMAN | Unverified - Unverified - Unverified - Unverified - Unverified - Verified - Verified - Verified - Verified - Verified - Verified - Unverified - | 11/30/1982 - 7/10/2002 - 6/2/2010 - 5/24/2013 - |
| 14-31-112-001-0000 13-24-402-002-0000 16-12-111-008-0000 13-12-316-033-0000 25-29-203-002-0000 25-28-101-033-0000 25-18-206-036-0000 25-21-426-001-0000 25-28-116-015-0000 25-21-204-007-0000 25-21-204-007-0000 25-21-204-007-0000 25-28-110-013-0000 25-28-110-013-0000 25-28-110-030-0000 25-28-110-030-0000 25-28-110-030-0000 25-28-110-030-0000 25-28-110-030-0000 25-28-110-030-0000 25-28-110-030-0000 25-28-110-030-0000 25-28-110-030-0000 25-28-110-030-0000 | 2346 W PALMER ST 2554 W BELMONT AVE 3012 N ALBANY AVE 4815 N SACRAMENTO AVE 915 W 120TH ST 12130 S GREEN ST 11934 S UNION AVE 334 W 104TH PL 147 W 118TH ST 12137 S HALSTED ST 11119 S ASHLAND AVE 321 W 111TH PL 850 W 122ND ST 342 W 110TH PL 12111 S GREEN ST 640 W 120TH ST 11928 S STEWART AVE 12020 S LOWE AVE 12014 S LOWE AVE | Owned by City | POS-1 RS-3 RM-5 PMD 10 PMD 10 RS-3 RS-2 RS-3 CT-1 RT-4 RS-3 PMD 10 RS-3 PMD 10 RS-3 RS-3 RS-3 RS-3 RS-3 | 33 AVONDALE 33 AVONDALE 33 ALBANY PARK 34 WEST PULLMAN 34 WEST PULLMAN 34 ROSELAND 34 WEST PULLMAN 34 ROSELAND 34 WEST PULLMAN 34 MORGAN PARK 34 ROSELAND 34 WEST PULLMAN 34 ROSELAND 34 WEST PULLMAN 34 ROSELAND | Unverified - Unverified - Unverified - Unverified - Unverified - Verified - Verified - Verified - Verified - Verified - Verified - Unverified - | 11/30/1982 - 7/10/2002 - 6/2/2010 - 5/24/2013 - |
| 14-31-112-001-0000 13-24-402-002-0000 13-12-402-002-0000 13-12-316-033-0000 25-29-203-002-0000 25-28-101-033-0000 25-18-01-033-0000 25-18-10-033-0000 25-18-10-0000 25-28-116-015-0000 25-28-116-015-0000 25-29-209-036-0000 25-18-423-021-0000 25-28-107-030-0000 25-28-107-030-0000 25-28-107-030-0000 25-28-107-030-0000 25-28-107-030-0000 25-28-110-43-0000 25-28-110-43-0000 25-28-110-43-0000 25-16-215-017-0000 25-16-215-017-0000 | 2346 W PALMER ST 2554 W BELMONT AVE 3012 N ALBANY AVE 4815 N SACRAMENTO AVE 915 W 120TH ST 12130 5 GREEN ST 11934 S UNION AVE 334 W 104TH PL 147 W 118TH ST 12137 S HALSTED ST 11119 S ASHLAND AVE 321 W 111TH PL 850 W 122ND ST 342 W 110TH PL 12111 5 GREEN ST 640 W 120TH ST 11928 S STEWART AVE 12020 S LOWE AVE 12014 S LOWE AVE 10538 5 PERRY AVE 10555 P SPERY AVE 311 W 106TH PL | Owned by City | POS-1 RS-3 RM-5 PMD 10 PMD 10 RS-3 RS-2 RS-3 C1-1 RT-4 RS-3 PMD 10 RT-4 RS-3 RS-3 RS-3 RS-3 RS-3 RS-3 RS-3 RS-3 | 33 AVONDALE 33 AVONDALE 33 ALBANY PARK 34 WEST PULLMAN 34 WEST PULLMAN 34 ROSELAND 34 WEST PULLMAN 34 ROSELAND 34 WEST PULLMAN 34 ROSELAND 34 ROSELAND 34 ROSELAND | Unverified - Unverified - Unverified - Unverified - Unverified - Verified - Verified - Verified - Verified - Verified - Verified - Unverified - | 11/30/1982 - 7/10/2002 - 6/2/2010 - 5/24/2013 - |
| 14-31-112-001-0000 13-24-402-002-0000 13-12-316-033-0000 25-29-203-002-0000 25-28-101-033-0000 25-28-101-033-0000 25-28-101-033-0000 25-28-116-015-0000 25-28-116-015-0000 25-28-209-036-0000 25-28-209-036-0000 25-28-102-038-0000 25-28-102-038-0000 25-28-110-030-0000 25-28-110-030-0000 25-28-110-030-0000 25-28-110-030-0000 25-28-110-030-0000 25-28-110-031-00000 25-28-110-031-00000 25-28-110-031-00000 25-28-110-031-00000 25-28-110-031-00000 25-28-110-031-00000 25-28-110-031-00000 25-28-110-031-00000 25-28-110-031-00000 | 2346 W PALMER ST 2554 W BELMONT AVE 3012 N ALBANY AVE 4815 N SACRAMENTO AVE 915 W 120TH ST 12130 5 GREEN ST 11934 S UNION AVE 334 W 104TH PL 147 W 118TH ST 12137 S HALSTED ST 11119 S ASHLAND AVE 321 W 111TH PL 850 W 122ND ST 342 W 110TH PL 12111 5 GREEN ST 640 W 120TH ST 11928 S STEWART AVE 12020 S LOWE AVE 12014 S LOWE AVE 12038 S PERRY AVE | Owned by City | POS-1 RS-3 RM-5 PMD 10 PMD 10 RS-3 RS-2 RS-3 PMD 10 RS-3 PMD 10 RT-4 RS-3 RS-3 RS-3 RS-3 RS-3 RS-3 RS-3 | 33 AVONDALE 33 AVONDALE 33 ALBANY PARK 34 WEST PULLMAN 34 WEST PULLMAN 34 ROSELAND 34 WEST PULLMAN 34 ROSELAND | Unverified - Unverified - Unverified - Unverified - Unverified - Verified - Verified - Verified - Verified - Verified - Verified - Unverified - | 11/30/1982 - 7/10/2002 - 6/2/2010 - 5/24/2013 - |
| 14-31-112-001-0000 13-24-402-002-0000 13-12-316-033-0000 25-29-203-002-0000 25-28-101-033-0000 25-28-101-033-0000 25-28-101-033-0000 25-28-116-015-0000 25-28-116-015-0000 25-28-116-015-0000 25-28-102-038-0000 25-16-213-020-0000 25-28-101-030-0000 25-28-101-030-0000 25-28-101-030-0000 25-28-110-030-0000 25-28-110-030-0000 25-28-110-030-0000 25-16-211-030-0000 25-16-211-030-0000 25-16-211-030-0000 25-16-211-030-0000 25-16-211-030-0000 25-16-211-030-0000 25-16-211-030-0000 25-16-211-030-0000 25-16-211-030-0000 25-16-211-030-0000 25-16-211-030-0000 25-16-211-030-0000 25-16-211-030-0000 25-16-211-030-0000 25-16-211-030-0000 | 2346 W PALMER ST 2554 W BELMONT AVE 3012 N ALBANY AVE 4815 N SACRAMENTO AVE 915 W 120TH ST 12130 5 GREEN ST 11934 S UNION AVE 334 W 104TH PL 147 W 118TH ST 12137 5 HALSTED ST 11119 S ASHLAND AVE 321 W 111TH PL 850 W 122ND ST 342 W 110TH PL 12111 5 GREEN ST 640 W 120TH ST 11928 S STEWART AVE 12020 S LOWE AVE 12014 S LOWE AVE 12038 S PERRY AVE 10555 S PERRY AVE 311 W 105TH PL 342 W 109TH ST | Owned by City | POS-1 RS-3 RM-5 PMD 10 PMD 10 RS-3 RS-2 RS-3 PMD 10 RS-3 PMD 10 RT-4 RS-3 RS-3 RS-3 RS-3 RS-3 RS-3 RS-3 RS-3 | 33 AVONDALE 33 AVONDALE 33 ALBANY PARK 34 WEST PULLMAN 34 WEST PULLMAN 34 ROSELAND 34 WEST PULLMAN 34 ROSELAND 34 ROSELAND 34 ROSELAND 34 ROSELAND 34 ROSELAND | Unverified - Unverified - Unverified - Unverified - Unverified - Verified - Verified - Verified - Verified - Verified - Verified - Unverified - | 11/30/1982 - 7/10/2002 - 6/2/2010 - 5/24/2013 - |
| 14-31-112-001-0000 13-24-402-002-0000 13-12-316-033-0000 25-29-203-002-0000 25-28-101-033-0000 25-28-101-033-0000 25-28-101-033-0000 25-28-116-015-0000 25-28-116-015-0000 25-29-209-036-0000 25-28-102-038-0000 25-28-102-038-0000 25-28-102-038-0000 25-28-102-038-0000 25-28-102-038-0000 25-28-102-038-0000 25-28-102-038-0000 25-28-102-038-0000 25-28-102-038-0000 25-28-102-038-0000 25-28-102-038-0000 25-28-102-038-0000 25-28-102-038-0000 25-28-102-038-0000 25-28-102-038-0000 25-28-102-038-0000 25-28-102-038-0000 25-28-102-038-0000 25-28-102-038-0000 25-28-102-038-0000 25-28-102-038-0000 25-28-102-038-0000 25-28-102-038-0000 25-28-102-038-0000 25-28-102-038-0000 25-28-102-038-0000 25-28-102-038-0000 | 2346 W PALMER ST 2554 W BELMONT AVE 3012 N ALBANY AVE 4815 N SACRAMENTO AVE 915 W 120TH ST 12130 S GREEN ST 11934 S UNION AVE 334 W 104TH PL 147 W 118TH ST 12137 S HALSTED ST 11119 S ASHLAND AVE 321 W 111TH PL 850 W 122ND ST 342 W 110TH PL 12111 S GREEN ST 640 W 120TH ST 11928 S STEWART AVE 12020 S LOWE AVE 12014 S LOWE AVE 10538 S PERRY AVE 10555 S PERRY AVE 131 W 106TH PL 342 W 109TH ST | Owned by City | POS-1 RS-3 RM-5 PMD 10 PMD 10 RS-3 RS-2 RS-3 C1-1 RT-4 RS-3 PMD 10 RS-3 PMD 10 RS-3 RS-3 RS-3 RS-3 RS-3 RS-3 RS-3 RS-3 | 33 AVONDALE 33 AVONDALE 33 ALBANY PARK 34 WEST PULLMAN 34 WEST PULLMAN 34 ROSELAND 34 WEST PULLMAN 34 ROSELAND 34 WEST PULLMAN 34 MORGAN PARK 34 ROSELAND 34 WEST PULLMAN 34 ROSELAND 34 ROSELAND 34 ROSELAND 34 ROSELAND | Unverified - Unverified - Unverified - Unverified - Unverified - Verified - Verified - Verified - Verified - Verified - Verified - Unverified - | 11/30/1982 - 7/10/2002 - 6/2/2010 - 5/24/2013 - |
| 14-31-112-001-0000 13-24-402-002-0000 13-12-4102-002-0000 13-12-316-033-0000 25-29-203-002-0000 25-28-101-033-0000 25-28-101-033-0000 25-28-101-033-0000 25-28-116-015-0000 25-28-116-015-0000 25-28-116-015-0000 25-29-209-036-0000 25-28-102-004-0000 25-28-107-030-0000 25-28-107-030-0000 25-28-107-030-0000 25-28-107-030-0000 25-28-110-043-0000 25-28-110-043-0000 25-16-215-017-0000 25-16-215-017-0000 25-16-217-018-0000 25-16-117-018-0000 25-16-117-018-0000 25-16-117-018-0000 25-11-113-0027-00000 25-21-113-0027-00000 | 2346 W PALMER ST 2554 W BELMONT AVE 3012 N ALBANY AVE 4815 N SACRAMENTO AVE 915 W 120TH ST 12130 5 GREEN ST 11934 S UNION AVE 334 W 104TH PL 147 W 118TH ST 12137 S HALSTED ST 11119 S ASHLAND AVE 321 W 111TH PL 850 W 122ND ST 342 W 110TH PL 12111 5 GREEN ST 640 W 120TH ST 11928 S STEWART AVE 12020 S LOWE AVE 12038 S PERRY AVE 10555 S PERRY AVE 311 W 105TH PL 342 W 105TH PL 342 W 105TH PL 342 W 105TH ST 11405 S STEWART AVE | Owned by City | POS-1 RS-3 RM-5 PMD 10 PMD 10 RS-3 RS-2 RS-3 PMD 10 RT-4 RS-3 PMD 10 RT-4 RS-3 RS-3 RS-3 RS-3 RS-3 RS-3 RS-3 RS-3 | 33 AVONDALE 33 AVONDALE 33 ALBANY PARK 34 WEST PULLMAN 34 WEST PULLMAN 34 ROSELAND 34 WEST PULLMAN 34 ROSELAND | Unverified - Unverified - Unverified - Unverified - Unverified - Verified - Verified - Verified - Verified - Verified - Verified - Unverified - | 11/30/1982 - 7/10/2002 - 6/2/2010 - 5/24/2013 - |
| 14-31-112-001-0000 13-24-402-002-0000 13-12-316-033-0000 25-29-203-002-0000 25-28-101-033-0000 25-28-101-033-0000 25-28-101-033-0000 25-28-116-015-0000 25-28-116-015-0000 25-28-116-015-0000 25-28-104-007-0000 25-29-209-036-0000 25-28-102-038-0000 25-28-102-038-0000 25-28-110-030-0000 25-28-110-030-0000 25-28-110-030-0000 25-28-110-030-0000 25-28-110-030-0000 25-28-110-030-0000 25-28-110-030-0000 25-28-110-030-0000 25-28-110-030-0000 25-28-110-030-0000 25-28-110-030-0000 25-21-130-00000 25-21-130-000000 25-21-130-0000000 25-21-130-002-00000 25-21-130-002-00000 25-21-130-00000000000000000000000000000000 | 2346 W PALMER ST 2554 W BELMONT AVE 3012 N ALBANY AVE 4815 N SACRAMENTO AVE 915 W 120TH ST 12130 5 GREEN ST 11934 S UNION AVE 334 W 104TH PL 147 W 118TH ST 12137 5 HALSTED ST 11119 5 ASHLAND AVE 321 W 111TH PL 850 W 122ND ST 342 W 110TH PL 12111 5 GREEN ST 640 W 120TH ST 11928 S STEWART AVE 12020 5 LOWE AVE 12014 S LOWE AVE 12014 S LOWE AVE 10538 5 PERRY AVE 311 W 105TH PL 342 W 109TH ST 11340 5 STEWART AVE 11405 S NORMAL AVE 1419 W 113TH PL | Owned by City | POS-1 RS-3 RM-5 PMD 10 PMD 10 RS-3 RS-2 RS-3 PMD 10 RS-3 PMD 10 RS-3 RS-3 RS-3 RS-3 RS-3 RS-3 RS-3 RS-2 RS-3 RS-2 RS-3 | 33 AVONDALE 33 AVONDALE 33 AVONDALE 34 AVONDALE 34 WEST PULLMAN 34 ROSELAND | Unverified - Unverified - Unverified - Unverified - Unverified - Verified - Unverified - | 11/30/1982 - 7/10/2002 - 6/2/2010 - 5/24/2013 - |
| 14-31-112-001-0000 13-24-402-002-0000 13-12-4102-002-0000 13-12-316-033-0000 25-29-203-002-0000 25-28-101-033-0000 25-18-01-033-0000 25-18-10-033-0000 25-18-10-033-0000 25-18-10-033-0000 25-28-116-015-0000 25-28-116-015-0000 25-29-209-036-0000 25-18-10-004-0000 25-28-107-030-0000 25-28-107-030-0000 25-28-107-030-0000 25-28-103-030-0000 25-28-110-043-0000 25-28-110-043-0000 25-16-215-017-0000 25-16-215-017-0000 25-16-215-017-0000 25-11-1007-00000 25-21-130-002-00000 25-21-130-00000000000000000000000000000000 | 2346 W PALMER ST 2554 W BELMONT AVE 3012 N ALBANY AVE 4815 N SACRAMENTO AVE 915 W 120TH ST 12130 5 GREEN ST 11934 S UNION AVE 334 W 104TH PL 147 W 118TH ST 12137 S HALSTED ST 11119 S ASHLAND AVE 321 W 111TH PL 850 W 122ND ST 342 W 110TH PL 12111 5 GREEN ST 640 W 120TH ST 11928 S STEWART AVE 12020 S LOWE AVE 12038 S PERRY AVE 10555 S PERRY AVE 311 W 105TH PL 342 W 105TH ST 11340 S STEWART AVE 11140 S S STEWART AVE 11410 S S S GLENROY AVE 327 W 105TH ST | Owned by City | POS-1 RS-3 RM-5 PMD 10 PMD 10 RS-3 RS-2 RS-3 PMD 10 RT-4 RS-3 PMD 10 RT-4 RS-3 RS-3 RS-3 RS-3 RS-3 RS-3 RS-2 RS-3 RS-2 RS-2 RS-3 RS-2 RS-3 | 33 AVONDALE 33 AVONDALE 33 ALBANY PARK 34 WEST PULLMAN 34 WEST PULLMAN 34 ROSELAND 34 WEST PULLMAN 34 ROSELAND 35 WEST PULLMAN 36 MORGAN PARK 37 ROSELAND 38 WEST PULLMAN 39 WEST PULLMAN 30 WEST PULLMAN 30 WEST PULLMAN 31 WEST PULLMAN 32 WEST PULLMAN 33 WEST PULLMAN 34 WEST PULLMAN 34 WEST PULLMAN 35 WEST PULLMAN 36 WEST PULLMAN 37 WEST PULLMAN 38 WEST PULLMAN 39 WEST PULLMAN 30 WEST PULLMAN 30 WEST PULLMAN 31 WEST PULLMAN 32 WEST PULLMAN 33 ROSELAND 34 ROSELAND | Unverified - Unverified - Unverified - Unverified - Unverified - Verified - Verified - Verified - Verified - Verified - Verified - Unverified - | 11/30/1982 - 7/10/2002 - 6/2/2010 - 5/24/2013 - |
| 14-31-112-001-0000 13-24-402-002-0000 13-12-316-033-0000 25-29-203-002-0000 25-28-101-033-0000 25-28-101-033-0000 25-28-101-033-0000 25-28-116-015-0000 25-28-116-015-0000 25-29-209-036-0000 25-29-209-036-0000 25-28-102-038-0000 25-28-102-038-0000 25-28-101-030-0000 25-28-101-030-0000 25-28-110-030-0000 25-28-110-030-0000 25-28-110-030-0000 25-28-110-030-0000 25-28-110-030-0000 25-28-110-030-0000 25-28-110-030-0000 25-16-215-017-00000 25-16-215-017-00000 25-16-215-017-00000 25-16-115-017-00000 25-11-130-002-00000 25-21-130-002-00000 25-21-130-002-00000 25-16-415-012-00000 25-16-415-012-000000 25-16-415-012-000000 25-16-415-012-000000000000000000000000000000000 | 2346 W PALMER ST 2554 W BELMONT AVE 3012 N ALBANY AVE 4815 N SACRAMENTO AVE 915 W 120TH ST 12130 S GREEN ST 11934 S UNION AVE 334 W 104TH PL 147 W 118TH ST 12137 S HALSTED ST 11119 S ASHLAND AVE 321 W 111TH PL 850 W 122ND ST 342 W 10TH PL 12111 S GREEN ST 640 W 120TH ST 11928 S STEWART AVE 12020 S LOWE AVE 12014 S LOWE AVE 12014 S LOWE AVE 10538 S PERRY AVE 311 W 106TH PL 342 W 109TH ST 11340 S STEWART AVE 11405 S NORMAL AVE 1419 W 113TH PL 10757 S GLENROY AVE 327 W 109TH ST | Owned by City | POS-1 RS-3 RM-5 PMD 10 PMD 10 RS-3 RS-2 RS-3 PMD 10 RS-3 PMD 10 RS-3 RS-3 RS-3 RS-3 RS-3 RS-3 RS-3 RS-2 RS-3 RS-2 RS-3 | 33 AVONDALE 33 AVONDALE 33 AVONDALE 34 WEST PULLMAN 34 WEST PULLMAN 34 ROSELAND 34 WEST PULLMAN 34 ROSELAND 35 WEST PULLMAN 36 MORGAN PARK 37 ROSELAND 38 WEST PULLMAN 39 WEST PULLMAN 30 WEST PULLMAN 30 WEST PULLMAN 31 WEST PULLMAN 32 WEST PULLMAN 33 WEST PULLMAN 34 WEST PULLMAN 34 WEST PULLMAN 35 WEST PULLMAN 36 WEST PULLMAN 37 WEST PULLMAN 38 WEST PULLMAN 39 WEST PULLMAN 30 WEST PULLMAN 30 WEST PULLMAN 31 WEST PULLMAN 32 WEST PULLMAN 33 WEST PULLMAN 34 WEST PULLMAN 34 ROSELAND 35 ROSELAND 36 ROSELAND 37 ROSELAND 38 MORGAN PARK 39 MORGAN PARK 31 MORGAN PARK 31 ROSELAND 31 ROSELAND 31 ROSELAND 32 ROSELAND 33 ROSELAND 34 ROSELAND | Unverified - Unverified - Unverified - Unverified - Unverified - Verified - Partially Verified - Verified - Verified - Verified - Verified - Unverified - | 11/30/1982 - 7/10/2002 - 6/2/2010 - 5/24/2013 - |
| 14-31-112-001-0000 13-24-402-002-0000 13-12-4102-002-0000 13-12-316-033-0000 25-29-203-002-0000 25-28-101-033-0000 25-18-01-033-0000 25-18-10-033-0000 25-18-10-033-0000 25-18-10-033-0000 25-28-116-015-0000 25-28-116-015-0000 25-29-209-036-0000 25-18-10-004-0000 25-28-107-030-0000 25-28-107-030-0000 25-28-107-030-0000 25-28-103-030-0000 25-28-110-043-0000 25-28-110-043-0000 25-16-215-017-0000 25-16-215-017-0000 25-16-215-017-0000 25-11-1007-00000 25-21-130-002-00000 25-21-130-00000000000000000000000000000000 | 2346 W PALMER ST 2554 W BELMONT AVE 3012 N ALBANY AVE 4815 N SACRAMENTO AVE 915 W 120TH ST 12130 5 GREEN ST 11934 S UNION AVE 334 W 104TH PL 147 W 118TH ST 12137 S HALSTED ST 11119 S ASHLAND AVE 321 W 111TH PL 850 W 122ND ST 342 W 110TH PL 12111 5 GREEN ST 640 W 120TH ST 11928 S STEWART AVE 12020 S LOWE AVE 12038 S PERRY AVE 10555 S PERRY AVE 311 W 105TH PL 342 W 105TH ST 11340 S STEWART AVE 11140 S S STEWART AVE 11410 S S S GLENROY AVE 327 W 105TH ST | Owned by City | POS-1 RS-3 RM-5 PMD 10 PMD 10 RS-3 RS-2 RS-3 PMD 10 RS-3 PMD 10 RS-3 PMD 10 RS-3 RS-3 RS-3 RS-3 RS-2 RS-2 RS-2 RS-3 RS-2 RS-3 RS-3 RS-2 RS-3 RS-3 RS-2 RS-3 RS-3 RS-3 RS-3 RS-3 RS-3 RS-3 RS-3 | 33 AVONDALE 33 AVONDALE 33 AVONDALE 34 AVONDALE 34 AVONDALE 34 MEST PULLMAN 34 WEST PULLMAN 36 WEST PULLMAN 37 WEST PULLMAN 38 WEST PULLMAN 39 WEST PULLMAN 30 WEST PULLMAN 30 WEST PULLMAN 31 WEST PULLMAN 32 WEST PULLMAN 34 WEST PULLMAN 34 ROSELAND | Unverified - Unverified - Unverified - Unverified - Unverified - Verified - Verified - Verified - Verified - Verified - Verified - Unverified - | 11/30/1982 - 7/10/2002 - 6/2/2010 - 5/24/2013 - |
| 14-31-112-001-0000 13-24-402-002-0000 13-12-4102-002-0000 13-12-316-033-0000 25-29-203-002-0000 25-28-101-033-0000 25-12-86-001-0000 25-18-10-1033-0000 25-18-10-1033-0000 25-18-10-1033-0000 25-18-10-1033-0000 25-18-10-10-10000 25-29-209-036-0000 25-18-10-040-0000 25-28-102-004-0000 25-28-107-030-0000 25-28-107-030-0000 25-28-103-0000 25-28-103-0000 25-28-103-00000 25-28-103-00000 25-28-103-00000 25-18-10-10-10-10-10-10-10-10-10-10-10-10-10- | 2346 W PALMER ST 2554 W BELMONT AVE 3012 N ALBANY AVE 4815 N SACRAMENTO AVE 915 W 120TH ST 12130 5 GREEN ST 11934 S UNION AVE 334 W 104TH PL 147 W 118TH ST 12137 S HALSTED ST 11119 S ASHLAND AVE 321 W 111TH PL 850 W 122ND ST 342 W 110TH PL 12111 5 GREEN ST 640 W 120TH ST 11928 S STEWART AVE 12020 S LOWE AVE 12038 S PERRY AVE 10555 S PERRY AVE 311 W 105TH PL 342 W 105TH ST 11440 S STEWART AVE 11455 S NORMAL AVE 1419 W 113TH PL 10757 S GLENROY AVE 327 W 105TH ST 10917 S WENTWORTH AVE 29 W 112TH ST 10840 S BISHOP ST | Owned by City | POS-1 RS-3 RM-5 PMD 10 PMD 10 RS-3 RS-2 RS-3 RS-2 RS-3 PMD 10 RT-4 RS-3 PMD 10 RT-4 RS-3 RS-3 RS-3 RS-3 RS-3 RS-2 RS-3 RS-2 RS-2 RS-2 RS-2 RS-2 RS-2 RS-2 RS-3 RS-3 RS-3 RS-3 RS-3 RS-3 RS-3 RS-3 | 33 AVONDALE 33 AVONDALE 33 ALBANY PARK 34 WEST PULLMAN 34 WEST PULLMAN 34 ROSELAND 34 WEST PULLMAN 34 ROSELAND 35 WEST PULLMAN 36 MORGAN PARK 37 ROSELAND 38 WEST PULLMAN 39 WEST PULLMAN 30 WEST PULLMAN 30 WEST PULLMAN 31 WEST PULLMAN 32 WEST PULLMAN 33 WEST PULLMAN 34 WEST PULLMAN 34 WEST PULLMAN 36 WEST PULLMAN 37 WEST PULLMAN 38 ROSELAND 39 ROSELAND 30 ROSELAND 31 ROSELAND 31 ROSELAND 32 ROSELAND 33 ROSELAND 34 ROSELAND 34 ROSELAND 34 ROSELAND 35 ROSELAND 36 ROSELAND 37 ROSELAND 38 ROSELAND 39 ROSELAND 31 ROSELAND 31 ROSELAND 31 ROSELAND 32 ROSELAND 33 ROSELAND 34 ROSELAND 35 ROSELAND 36 ROSELAND 37 ROSELAND 38 ROSELAND 38 ROSELAND 39 ROSELAND 31 ROSELAND 31 ROSELAND 31 ROSELAND 32 ROSELAND 33 ROSELAND 34 ROSELAND 34 ROSELAND 35 ROSELAND 36 ROSELAND 37 ROSELAND 38 ROSELAND 38 ROSELAND | Unverified - Unverified - Unverified - Unverified - Unverified - Verified - Partially Verified - Verified - Verified - Verified - Verified - Unverified - | 11/30/1982 - 7/10/2002 - 6/2/2010 - 5/24/2013 - |
| 14-31-112-001-0000 13-24-402-002-0000 13-12-316-033-0000 25-29-203-002-0000 25-28-101-038-0000 25-28-101-038-0000 25-28-101-038-0000 25-28-101-038-0000 25-28-116-015-0000 25-28-116-015-0000 25-29-209-036-0000 25-28-102-0000 25-28-102-0000 25-28-102-038-0000 25-28-102-038-0000 25-28-102-038-0000 25-28-101-038-0000 25-28-101-038-0000 25-28-110-038-0000 25-28-110-038-0000 25-28-110-038-0000 25-28-110-038-0000 25-28-110-038-0000 25-28-110-038-0000 25-28-110-038-0000 25-16-217-018-0000 25-16-217-018-0000 25-16-217-018-0000 25-16-117-018-0000 25-16-117-018-0000 25-16-117-018-0000 25-11-130-001000 25-11-130-001000 25-11-130-001000 25-11-130-001000 25-11-130-001000 25-11-130-001000 25-11-130-001000 25-11-130-001000 25-11-130-001000 25-11-130-001000 25-11-130-0010000 25-11-130-001000 25-11-130-001000 25-11-130-001000 25-11-130-0010000 25-11-130-0010000 25-11-130-0010000 | 2346 W PALMER ST 2554 W BELMONT AVE 3012 N ALBANY AVE 4815 N SACRAMENTO AVE 915 W 120TH ST 12130 S GREEN ST 11934 S UNION AVE 334 W 104TH PL 147 W 118TH ST 12137 S HALSTED ST 11119 S ASHLAND AVE 321 W 111TH PL 850 W 122ND ST 342 W 110TH PL 12111 S GREEN ST 640 W 120TH ST 11928 S STEWART AVE 12020 S LOWE AVE 12014 S LOWE AVE 12014 S LOWE AVE 12014 S LOWE AVE 110538 S PERRY AVE 311 W 105TH PL 342 W 109TH ST 11340 S STEWART AVE 1419 W 113TH PL 10757 S GLENROY AVE 327 W 109TH ST 10917 S WENTWORTH AVE 29 W 112TH ST 10840 S BISHOP ST 328 W 110TH PL | Owned by City | POS-1 RS-3 RM-5 PMD 10 PMD 10 RS-3 RS-2 RS-3 C1-1 RT-4 RS-3 PMD 10 RS-3 PMD 10 RS-3 PMD 10 RS-3 RS-3 RS-3 RS-3 RS-3 RS-3 RS-2 RS-2 RS-2 RS-2 RS-2 RS-2 RS-2 RS-3 RS-3 RS-3 RS-3 RS-3 RS-3 RS-3 RS-3 | 33 AVONDALE 33 AVONDALE 33 AVONDALE 34 WEST PULLMAN 34 WEST PULLMAN 34 ROSELAND 34 WEST PULLMAN 34 ROSELAND 35 WEST PULLMAN 36 MORGAN PARK 37 ROSELAND 38 WEST PULLMAN 39 WEST PULLMAN 30 WEST PULLMAN 30 WEST PULLMAN 31 WEST PULLMAN 32 WEST PULLMAN 33 WEST PULLMAN 34 WEST PULLMAN 34 WEST PULLMAN 35 WEST PULLMAN 36 WEST PULLMAN 37 WEST PULLMAN 38 WEST PULLMAN 39 WEST PULLMAN 30 WEST PULLMAN 30 WEST PULLMAN 31 WEST PULLMAN 32 WEST PULLMAN 33 ROSELAND 34 ROSELAND 34 ROSELAND 35 ROSELAND 36 ROSELAND 37 ROSELAND 38 ROSELAND 39 ROSELAND 30 ROSELAND 31 ROSELAND 31 ROSELAND 32 ROSELAND 33 ROSELAND 34 ROSELAND 34 ROSELAND 35 ROSELAND 36 ROSELAND 37 ROSELAND 38 ROSELAND 39 ROSELAND 30 ROSELAND 31 ROSELAND 31 ROSELAND 32 ROSELAND 33 ROSELAND 34 ROSELAND 34 ROSELAND | Unverified Unverified Unverified Unverified Unverified Verified Verified Verified Verified Verified Verified Unverified U | 11/30/1982 - 7/10/2002 - 6/2/2010 - 5/24/2013 - |
| 14-31-112-001-0000 13-24-402-002-0000 13-12-4102-002-0000 13-12-316-033-0000 25-29-203-002-0000 25-28-101-033-0000 25-28-101-033-0000 25-28-101-033-0000 25-28-116-015-0000 25-28-116-015-0000 25-29-209-036-0000 25-29-209-036-0000 25-28-102-030-0000 25-28-102-030-0000 25-28-102-030-0000 25-28-107-030-0000 25-28-110-030-0000 25-28-110-030-0000 25-28-110-030-0000 25-28-110-030-0000 25-28-110-030-0000 25-28-110-030-0000 25-16-217-018-0000 25-16-217-018-0000 25-16-217-018-0000 25-16-217-018-0000 25-16-217-018-0000 25-16-217-018-0000 25-16-217-018-0000 25-16-217-018-0000 25-16-217-018-0000 25-16-217-018-0000 25-16-217-018-0000 25-16-217-018-0000 25-16-217-018-0000 25-16-217-018-0000 25-16-217-018-0000 25-16-217-018-0000 25-16-217-018-0000 25-16-415-012-0000 25-16-415-012-0000 25-16-415-012-0000 25-16-417-005-0000 25-16-417-005-0000 25-16-423-027-0000 25-16-423-027-0000 25-16-423-027-0000 | 2346 W PALMER ST 2554 W BELMONT AVE 3012 N ALBANY AVE 4815 N SACRAMENTO AVE 915 W 120TH ST 12130 5 GREEN ST 11934 S UNION AVE 334 W 104TH PL 147 W 118TH ST 12137 5 HALSTED ST 11119 5 ASHLAND AVE 321 W 111TH PL 850 W 122ND ST 342 W 110TH PL 12111 5 GREEN ST 640 W 120TH ST 11928 S STEWART AVE 12020 S LOWE AVE 12014 S LOWE AVE 12014 S LOWE AVE 10538 S PERRY AVE 10555 S PERRY AVE 311 W 106TH PL 342 W 109TH ST 11340 S STEWART AVE 11405 S NORMAL AVE 1419 W 113TH PL 10757 S GLENROY AVE 327 W 109TH ST 10917 S WENTWORTH AVE 29 W 112TH ST 10840 S BISHOP ST 328 W 110TH PL 253 W 110TH PL | Owned by City | POS-1 RS-3 RM-5 PMD 10 PMD 10 RS-3 RS-2 RS-3 PMD 10 RS-3 PMD 10 RS-3 PMD 10 RT-4 RS-3 RS-3 RS-3 RS-2 RS-2 RS-2 RS-2 RS-2 RS-2 RS-2 RS-2 | 33 AVONDALE 33 AVONDALE 33 AVONDALE 34 AVONDALE 34 AVONDALE 34 MEST PULLMAN 34 WEST PULLMAN 36 WEST PULLMAN 37 WEST PULLMAN 38 WEST PULLMAN 39 WEST PULLMAN 30 WEST PULLMAN 30 WEST PULLMAN 31 WEST PULLMAN 32 WEST PULLMAN 34 WEST PULLMAN 34 WEST PULLMAN 34 WEST PULLMAN 35 WEST PULLMAN 36 WEST PULLMAN 37 WEST PULLMAN 38 WEST PULLMAN 39 WEST PULLMAN 30 WEST PULLMAN 30 WEST PULLMAN 31 WEST PULLMAN 32 WEST PULLMAN 34 WEST PULLMAN 34 ROSELAND 34 ROSELAND 34 MORGAN PARK 34 MORGAN PARK 34 ROSELAND | Unverified Unverified Unverified Unverified Unverified Verified Verified Verified Verified Verified Unverified | 11/30/1982 - 7/10/2002 - 6/2/2010 - 5/24/2013 - |
| 14-31-112-001-0000 13-24-402-002-0000 13-12-316-033-0000 25-29-203-002-0000 25-28-101-033-0000 25-28-101-033-0000 25-28-101-033-0000 25-28-101-035-0000 25-28-101-035-0000 25-28-101-035-0000 25-28-101-035-0000 25-28-101-035-0000 25-28-101-035-0000 25-28-101-035-0000 25-28-101-035-0000 25-28-101-035-0000 25-28-101-035-0000 25-28-101-035-0000 25-28-101-035-0000 25-28-101-035-0000 25-28-101-035-0000 25-28-101-035-0000 25-101-101-0000 25-101-101-0000 25-101-101-0000 25-101-101-0000 25-101-101-0000 25-101-101-0000 25-101-101-0000 25-101-101-0000 25-101-101-0000 25-101-101-0000 25-101-101-0000 25-101-101-0000 25-101-101-0000 25-101-101-0000 25-101-101-0000 25-101-101-0000 25-101-101-0000 25-101-101-0000 25-101-101-0000 25-101-101-0000 25-101-101-0000 25-101-101-0000 25-101-101-0000 25-101-101-0000 25-101-101-0000 25-101-101-0000 25-101-101-0000 25-101-101-0000 25-101-101-0000 25-101-101-0000 | 2346 W PALMER ST 2554 W BELMONT AVE 3012 N ALBANY AVE 4815 N SACRAMENTO AVE 915 W 120TH ST 12130 S GREEN ST 11934 S UNION AVE 334 W 104TH PL 147 W 118TH ST 12137 S HALSTED ST 11119 S ASHLAND AVE 321 W 111TH PL 850 W 122ND ST 342 W 110TH PL 12111 S GREEN ST 640 W 120TH ST 11298 S STEWART AVE 12020 S LOWE AVE 12014 S LOWE AVE 12014 S LOWE AVE 10538 S PERRY AVE 10555 S PERRY AVE 111340 S STEWART AVE 11405 S STEWART AVE 119 W 113TH PL 10757 S GLENROY AVE 327 W 109TH ST 10940 S BISHOP ST 328 W 110TH PL 253 W 110TH PL 253 W 110TH PL | Owned by City | POS-1 RS-3 RM-5 PMD 10 PMD 10 RS-3 RS-2 RS-3 RS-3 PMD 10 RT-4 RS-3 PMD 10 RT-4 RS-3 RS-3 RS-3 RS-3 RS-3 RS-2 RS-2 RS-2 RS-2 RS-2 RS-2 RS-2 RS-2 | 33 AVONDALE 33 AVONDALE 33 ALBANY PARK 34 WEST PULLMAN 34 WEST PULLMAN 34 WEST PULLMAN 34 ROSELAND 34 WEST PULLMAN 34 ROSELAND 36 ROSELAND 37 ROSELAND 38 ROSELAND 39 ROSELAND 31 ROSELAND 31 ROSELAND 31 ROSELAND 32 ROSELAND 33 ROSELAND 34 ROSELAND 34 ROSELAND 35 ROSELAND 36 ROSELAND 37 ROSELAND 38 ROSELAND 39 ROSELAND 31 ROSELAND 31 ROSELAND 31 ROSELAND | Unverified Unverified Unverified Unverified Unverified Verified Verified Verified Verified Unverified Unverifi | 11/30/1982 - 7/10/2002 - 6/2/2010 - 5/24/2013 - |
| 14-31-112-001-0000 13-24-402-002-0000 13-12-316-033-0000 25-29-203-002-0000 25-28-101-033-0000 25-28-101-033-0000 25-28-101-033-0000 25-28-101-033-0000 25-28-116-015-0000 25-28-116-015-0000 25-28-116-015-0000 25-29-209-036-0000 25-28-102-0000 25-28-102-038-0000 25-28-102-038-0000 25-28-102-038-0000 25-28-102-038-0000 25-28-102-038-0000 25-28-110-030-0000 25-28-110-030-0000 25-28-110-030-0000 25-28-110-030-0000 25-16-215-017-0000 25-16-215-017-0000 25-16-215-017-0000 25-16-215-017-0000 25-11-30-02-0000 25-21-113-012-00000 25-21-113-012-00000 25-21-113-012-00000 25-21-113-012-00000 25-16-415-012-00000 25-16-415-012-00000 25-16-415-012-00000 25-16-415-012-00000 25-16-415-012-00000 25-16-415-012-00000 25-16-415-012-00000 25-16-415-012-00000 25-16-415-012-00000 25-16-415-012-00000 25-17-309-013-00000 25-16-424-002-00000 25-17-328-031-00000 25-17-328-031-00000 | 2346 W PALMER ST 2554 W BELMONT AVE 3012 N ALBANY AVE 4815 N SACRAMENTO AVE 915 W 120TH ST 12130 S GREEN ST 11934 S UNION AVE 334 W 104TH PL 147 W 118TH ST 12137 S HALSTED ST 11119 S ASHLAND AVE 321 W 111TH PL 850 W 122ND ST 342 W 110TH PL 12111 S GREEN ST 640 W 120TH ST 11928 S STEWART AVE 12020 S LOWE AVE 12014 S LOWE AVE 12014 S LOWE AVE 12014 S LOWE AVE 11340 S STEWART AVE 11410 S NORMAL AVE 1419 W 113TH PL 10757 S GLENROY AVE 327 W 109TH ST 10917 S WENTWORTH AVE 29 W 112TH ST 10840 S BISHOP ST 328 W 110TH PL 253 W 110TH FT 1419 W 111TH FT 1419 W 111TH FT 1419 W 111TH FT 1530 W 110TH FT 15419 W 111TH FT 16419 W 111TH FT 1652 W 111TH FT 1653 W 110TH FT 1653 W 110TH FT 1654 W 110TH FT 1655 W 110TH FT 1657 W 110TH FT 1658 W 110TH FT 1659 W 110 | Owned by City | POS-1 RS-3 RM-5 PMD 10 PMD 10 RS-3 RS-2 RS-3 PMD 10 RT-4 RS-3 PMD 10 RT-4 RS-3 RS-3 RS-3 RS-3 RS-3 RS-3 RS-3 RS-3 | 33 AVONDALE 33 AVONDALE 33 AVONDALE 34 AVONDALE 34 AVONDALE 34 AVONDALE 34 WEST PULLMAN 34 ROSELAND 36 ROSELAND 37 ROSELAND 38 ROSELAND 39 ROSELAND 39 ROSELAND 30 ROSELAND 31 ROSELAND 31 ROSELAND 32 ROSELAND 34 ROSELAND 36 ROSELAND 37 ROSELAND 38 ROSELAND | Unverified Unverified Unverified Unverified Unverified Verified Verified Verified Verified Verified Unverified | 11/30/1982 - 7/10/2002 - 6/2/2010 - 5/24/2013 - |
| 14-31-112-001-0000 13-24-402-002-0000 13-12-4102-002-0000 13-12-316-033-0000 25-29-203-002-0000 25-28-101-033-0000 25-28-101-033-0000 25-28-101-033-0000 25-28-116-015-0000 25-28-116-015-0000 25-29-209-036-0000 25-28-102-038-0000 25-28-102-038-0000 25-28-102-038-0000 25-28-102-038-0000 25-28-102-038-0000 25-28-102-038-0000 25-28-102-038-0000 25-28-102-038-0000 25-28-110-030-0000 25-28-110-030-0000 25-28-110-030-0000 25-16-214-041-0000 25-16-214-041-0000 25-16-214-041-0000 25-16-214-041-0000 25-16-217-018-0000 25-16-217-018-0000 25-11-302-009-0000 25-11-302-009-0000 25-11-302-009-0000 25-16-415-012-0000 25-16-415-012-0000 25-16-415-012-0000 25-16-415-012-0000 25-16-415-012-0000 25-16-415-012-0000 25-16-415-012-0000 25-16-415-012-0000 25-16-415-012-0000 25-16-415-012-0000 25-16-415-012-0000 25-16-415-012-0000 25-16-415-012-0000 25-16-415-012-0000 25-16-206-099-0000 25-16-500-007-0000 | 2346 W PALMER ST 2554 W BELMONT AVE 3012 N ALBANY AVE 4815 N SACRAMENTO AVE 915 W 120TH ST 12130 5 GREEN ST 11934 S UNION AVE 334 W 104TH PL 147 W 118TH ST 12137 5 HALSTED ST 11119 5 ASHLAND AVE 321 W 111TH PL 850 W 122ND ST 342 W 110TH PL 12111 5 GREEN ST 640 W 120TH ST 11928 S STEWART AVE 12020 S LOWE AVE 12014 S LOWE AVE 12014 S LOWE AVE 12014 S LOWE AVE 10555 S PERRY AVE 311 W 106TH PL 342 W 109TH ST 11340 S STEWART AVE 11405 S NORMAL AVE 1419 W 113TH PL 10757 S GLENROY AVE 327 W 109TH ST 10917 S WENTWORTH AVE 29 W 112TH ST 10840 S BISHOP ST 328 W 110TH PL 253 W 110TH PL 253 W 110TH ST 1419 W 110TH ST 330 W 105TH ST 1419 W 110TH ST 348 W 105TH ST | Owned by City | POS-1 RS-3 RM-5 PMD 10 PMD 10 RS-3 RS-2 RS-3 PMD 10 RS-3 PMD 10 RT-4 RS-3 PMD 10 RT-4 RS-3 RS-2 RS-2 RS-2 RS-2 RS-2 RS-2 RS-2 RS-2 | 33 AVONDALE 33 AVONDALE 33 AVONDALE 34 AVONDALE 34 AVONDALE 34 AVONDALE 34 WEST PULLMAN 34 ROSELAND 34 ROSELAND 34 ROSELAND 34 MORGAN PARK 34 MORGAN PARK 34 ROSELAND | Unverified Unverified Unverified Unverified Verified Verified Verified Verified Verified Verified Unverified U | 11/30/1982 - 7/10/2002 - 6/2/2010 - 5/24/2013 - |
| 14-31-112-001-0000 13-24-402-002-0000 13-12-316-033-0000 25-29-203-002-0000 25-29-209-047-0000 25-28-101-033-0000 25-28-101-033-0000 25-28-101-035-0000 25-28-101-035-0000 25-28-116-015-0000 25-28-116-015-0000 25-29-209-036-0000 25-28-102-038-0000 25-28-102-038-0000 25-28-102-038-0000 25-28-102-038-0000 25-28-110-030-0000 25-28-110-030-0000 25-28-110-030-0000 25-28-110-030-0000 25-28-110-030-0000 25-28-110-030-0000 25-11-302-00000 25-16-215-017-0000 25-16-215-017-0000 25-16-215-017-0000 25-16-117-018-0000 25-11-302-009-0000 25-11-302-009-0000 25-11-318-010-0000 25-16-417-015-0000 25-16-417-015-00000 25-16-417-015-00000 25-16-417-015-00000 25-16-417-015-00000 25-16-417-015-00000 25-16-417-015-00000 25-16-417-015-00000 25-16-417-015-00000 25-16-417-015-00000 25-16-417-015-00000 25-16-417-015-00000 25-16-417-015-00000 25-16-417-015-00000 25-16-417-000000 25-16-417-000000 25-16-417-00000000000000000000000000000000000 | 2346 W PALMER ST 2554 W BELMONT AVE 3012 N ALBANY AVE 4815 N SACRAMENTO AVE 915 W 120TH ST 12130 S GREEN ST 11934 S UNION AVE 334 W 104TH PL 147 W 118TH ST 12137 S HALSTED ST 11119 S ASHLAND AVE 321 W 111TH PL 850 W 122ND ST 342 W 110TH PL 12111 S GREEN ST 640 W 120TH ST 11928 S STEWART AVE 12020 S LOWE AVE 12014 S LOWE AVE 12014 S LOWE AVE 12038 S PERRY AVE 311 W 105TH PL 342 W 105TH ST 11340 S STEWART AVE 11405 S NORMAL AVE 1419 W 113TH PL 10757 S GLENROY AVE 227 W 109TH ST 10940 S BISHOP ST 328 W 110TH PL 253 W 110TH PL 253 W 110TH ST 1419 W 110TH ST 348 W 105TH ST 1419 W 110TH ST 348 W 110TH ST 349 W 115TH ST 349 W 115TH ST 349 W 105TH ST 349 W 105TH ST 349 W 115TH ST 349 W 115TH ST 349 W 105TH ST 349 W 115TH ST | Owned by City | POS-1 RS-3 RM-5 PMD 10 PMD 10 RS-3 RS-2 RS-3 RS-3 PMD 10 RT-4 RS-3 RS-3 RS-3 RS-3 RS-3 RS-3 RS-2 RS-2 RS-2 RS-2 RS-2 RS-2 RS-3 RS-3 RS-3 RS-3 RS-3 RS-3 RS-3 RS-3 | 33 AVONDALE 33 AVONDALE 33 ALBANY PARK 34 WEST PULLMAN 34 WEST PULLMAN 34 WEST PULLMAN 34 ROSELAND 34 WEST PULLMAN 34 ROSELAND 36 ROSELAND 37 ROSELAND 38 ROSELAND 39 ROSELAND 39 ROSELAND 30 ROSELAND 31 ROSELAND 31 ROSELAND 32 ROSELAND 33 ROSELAND 34 ROSELAND 34 ROSELAND 35 ROSELAND 36 ROSELAND 37 ROSELAND 38 ROSELAND 39 ROSELAND 30 ROSELAND 30 ROSELAND 31 ROSELAND 31 ROSELAND 32 ROSELAND 33 ROSELAND 34 ROSELAND 34 ROSELAND 35 ROSELAND 36 ROSELAND 36 ROSELAND 37 ROSELAND 38 ROSELAND | Unverified Unverified Unverified Unverified Verified Verified Verified Verified Verified Unverified | 11/30/1982 - 7/10/2002 - 6/2/2010 - 5/24/2013 - |
| 14-31-112-001-0000 13-24-402-002-0000 13-12-316-033-0000 25-29-203-002-0000 25-28-101-033-0000 25-28-101-033-0000 25-38-101-033-0000 25-38-101-033-0000 25-38-101-030-0000 25-38-116-015-0000 25-38-116-015-0000 25-38-102-0000 25-38-102-0000 25-38-102-0000 25-38-102-0000 25-38-102-0000 25-38-102-0000 25-38-102-0000 25-38-102-0000 25-38-102-0000 25-38-102-0000 25-38-102-0000 25-38-102-0000 25-38-102-0000 25-38-102-0000 25-38-102-0000 25-38-102-0000 25-38-102-0000 25-38-102-0000 25-38-102-0000 25-38-102-0000 25-38-102-00000 25-38-38-38-38-38-38-38-38-38-38-38-38-38- | 2346 W PALMER ST 2554 W BELMONT AVE 3012 N ALBANY AVE 4815 N SACRAMENTO AVE 915 W 120TH ST 12130 S GREEN ST 11934 S UNION AVE 334 W 104TH PL 147 W 118TH ST 12137 S HALSTED ST 11119 S ASHLAND AVE 321 W 111TH PL 850 W 122ND ST 342 W 110TH PL 12111 S GREEN ST 640 W 120TH ST 11928 S STEWART AVE 12020 S LOWE AVE 12014 S LOWE AVE 12014 S LOWE AVE 12014 S LOWE AVE 10538 S PERRY AVE 311 W 105TH PL 342 W 109TH ST 11340 S STEWART AVE 1419 W 113TH PL 10757 S GLENROY AVE 327 W 109TH ST 10917 S WENTWORTH AVE 29 W 112TH ST 10840 S BISHOP ST 328 W 110TH ST 1419 W 10TH ST 1419 S PARNELL AVE 11841 S GREEN ST | Owned by City | POS-1 RS-3 RM-5 PMD 10 PMD 10 RS-3 RS-2 RS-3 PMD 10 RS-3 PMD 10 RS-3 PMD 10 RS-3 RS-2 RS-3 RS-3 RS-2 RS-2 RS-2 RS-2 RS-2 RS-3 RS-3 RS-3 RS-3 RS-3 RS-3 RS-3 RS-3 | 33 AVONDALE 33 AVONDALE 33 AVONDALE 34 AVONDALE 34 AVONDALE 34 AVONDALE 34 WEST PULLMAN 34 ROSELAND 36 ROSELAND 37 ROSELAND 38 ROSELAND 39 ROSELAND 31 ROSELAND 31 ROSELAND 31 ROSELAND 32 ROSELAND 34 ROSELAND 36 ROSELAND 37 ROSELAND 38 ROSELAND 39 ROSELAND 30 ROSELAND 31 ROSELAND 31 ROSELAND 32 ROSELAND 33 ROSELAND 34 ROSELAND 34 ROSELAND 34 ROSELAND 36 ROSELAND 36 ROSELAND 37 ROSELAND 38 ROSELAND 38 ROSELAND 39 ROSELAND 30 ROSELAND 30 ROSELAND 31 ROSELAND 31 ROSELAND 32 ROSELAND 34 ROSELAND 35 ROSELAND 36 ROSELAND 36 ROSELAND 37 ROSELAND 38 ROSELAND 38 ROSELAND 38 ROSELAND 39 ROSELAND 30 ROSELAND 30 ROSELAND 30 ROSELAND 31 ROSELAND 32 ROSELAND 34 ROSELAND 35 ROSELAND 36 ROSELAND 37 ROSELAND 38 ROSELAND 38 ROSELAND 39 ROSELAND 30 ROSELAND 30 ROSELAND 30 ROSELAND 31 ROSELAND 31 ROSELAND 32 ROSELAND 34 ROSELAND 34 ROSELAND | Unverified Unverified Unverified Unverified Verified Verified Verified Verified Verified Verified Unverified Partially Verified Partially Verified Perified | 11/30/1982 - 7/10/2002 - 6/2/2010 - 5/24/2013 |
| 14-31-112-001-0000 13-24-402-002-0000 13-12-4102-002-0000 13-12-316-033-0000 25-29-203-002-0000 25-28-101-033-0000 25-28-101-033-0000 25-28-101-033-0000 25-28-116-015-0000 25-28-116-015-0000 25-28-116-015-0000 25-29-209-036-0000 25-28-102-030-0000 25-28-102-030-0000 25-28-102-030-0000 25-28-102-030-0000 25-28-102-030-0000 25-28-110-030-0000 25-28-110-030-0000 25-28-110-030-0000 25-28-110-030-0000 25-28-110-030-0000 25-16-214-041-0000 25-16-214-041-0000 25-16-214-041-0000 25-16-214-041-0000 25-16-214-041-0000 25-16-214-041-0000 25-16-214-041-0000 25-16-214-041-0000 25-16-415-012-0000 25-16-415-012-0000 25-16-415-012-0000 25-16-415-012-0000 25-16-415-012-0000 25-16-415-012-0000 25-16-415-012-0000 25-16-415-012-0000 25-16-415-012-0000 25-16-415-012-0000 25-16-415-012-0000 25-16-415-012-0000 25-16-415-012-0000 25-16-415-012-0000 25-16-415-012-0000 25-16-415-012-0000 25-16-415-012-0000 25-16-415-012-0000 25-16-415-012-0000 25-16-415-012-0000 25-16-415-012-0000 25-16-415-012-0000 25-16-415-012-0000 25-16-415-012-0000 25-16-415-012-0000 25-16-415-012-0000 25-16-415-012-0000 25-16-415-012-0000 25-16-415-012-0000 25-16-415-012-0000 25-16-415-012-0000 25-16-415-012-0000 25-16-415-012-0000 25-16-415-012-0000 25-16-415-012-0000 25-16-415-012-0000 25-16-415-012-0000 25-16-415-012-0000 25-16-415-012-0000 25-16-415-012-0000 25-16-415-012-0000 25-16-415-012-0000 25-16-415-012-0000 25-16-415-012-0000 25-16-415-012-0000 25-16-415-012-0000 25-16-415-012-0000 25-16-415-012-0000 25-16-415-012-0000 25-16-415-012-0000 25-16-415-012-0000 25-16-415-012-0000 25-16-415-012-0000 25-16-415-012-0000 25-16-415-012-0000 25-16-415-012-0000 25-16-415-012-0000 25-16-415-012-0000 25-16-415-012-0000 25-16-415-012-0000 25-16-415-012-0000 25-16-415-012-0000 25-16-415-012-0000 25-16-415-012-0000 25-16-415-012-0000 25-16-415-012-0000 25-16-415-012-0000 | 2346 W PALMER ST 2554 W BELMONT AVE 3012 N ALBANY AVE 4815 N SACRAMENTO AVE 915 W 120TH ST 12130 5 GREEN ST 11934 S UNION AVE 334 W 104TH PL 147 W 118TH ST 12137 S HALSTED ST 11119 S ASHLAND AVE 321 W 111TH PL 850 W 122ND ST 342 W 110TH PL 12111 5 GREEN ST 640 W 120TH ST 11928 S STEWART AVE 12020 S LOWE AVE 12014 S LOWE AVE 12014 S LOWE AVE 12014 S LOWE AVE 10555 S PERRY AVE 311 W 105TH PL 342 W 109TH ST 11340 S STEWART AVE 1419 S STEWART AVE 1419 S S SEWART AVE 1419 S S S S S S S S S S S S S S S S S S S | Owned by City | POS-1 RS-3 RM-5 PMD 10 PMD 10 RS-3 RS-2 RS-3 PMD 10 RS-3 PMD 10 RT-4 RS-3 RS-3 RS-3 RS-2 RS-2 RS-2 RS-2 RS-2 RS-2 RS-2 RS-2 | 33 AVONDALE 33 AVONDALE 33 AVONDALE 34 AVONDALE 34 AVONDALE 34 AVONDALE 34 WEST PULLMAN 34 ROSELAND 36 ROSELAND 37 ROSELAND 38 ROSELAND 39 ROSELAND 30 ROSELAND 31 ROSELAND 31 ROSELAND 32 ROSELAND 33 ROSELAND 34 ROSELAND 35 ROSELAND 36 ROSELAND 37 ROSELAND 38 ROSELAND 39 ROSELAND 30 ROSELAND 31 ROSELAND 31 ROSELAND 32 ROSELAND 33 ROSELAND 34 ROSELAND 35 ROSELAND 36 ROSELAND 37 ROSELAND 38 ROSELAND 39 ROSELAND 30 ROSELAND 31 ROSELAND 31 ROSELAND 32 ROSELAND 33 ROSELAND 34 ROSELAND 34 ROSELAND 35 ROSELAND 36 ROSELAND 37 ROSELAND 38 ROSELAND 39 ROSELAND 30 ROSELAND 31 ROSELAND 31 ROSELAND 32 ROSELAND 33 ROSELAND 34 ROSELAND 34 ROSELAND 34 ROSELAND 34 ROSELAND 35 ROSELAND 36 ROSELAND 37 ROSELAND 37 ROSELAND 38 ROSELAND 39 ROSELAND 30 ROSELAND 31 ROSELAND 31 ROSELAND 32 ROSELAND 33 ROSELAND 34 ROSELAND 34 ROSELAND | Unverified Unverified Unverified Unverified Verified Verified Verified Verified Verified Unverified Partially Verified Verifie | 11/30/1982 - 7/10/2002 - 6/2/2010 - 5/24/2013 |
| 14-31-112-001-0000 13-24-402-002-0000 13-12-316-033-0000 25-29-203-002-0000 25-29-209-047-0000 25-28-101-033-0000 25-16-206-036-0000 25-28-116-015-0000 25-28-116-015-0000 25-28-116-015-0000 25-29-209-036-0000 25-21-204-007-0000 25-29-209-036-00000 25-28-102-038-00000 25-28-102-038-00000 25-28-102-038-00000 25-28-102-038-00000 25-28-110-030-00000 25-28-110-030-00000 25-28-110-030-00000 25-28-110-030-00000 25-16-215-017-00000 25-16-215-017-00000 25-16-215-017-00000 25-16-215-017-00000 25-16-11-012-000000 25-11-13-012-00000000000000000000000000000 | 2346 W PALMER ST 2554 W BELMONT AVE 3012 N ALBANY AVE 4815 N SACRAMENTO AVE 915 W 120TH ST 12130 S GREEN ST 11934 S UNION AVE 334 W 104TH PL 147 W 118TH ST 12137 S HALSTED ST 11119 S ASHLAND AVE 321 W 111TH PL 850 W 122ND ST 342 W 10TH PL 12111 S GREEN ST 640 W 120TH ST 11928 S STEWART AVE 12020 S LOWE AVE 12014 S LOWE AVE 12014 S LOWE AVE 10538 S PERRY AVE 311 W 106TH PL 342 W 109TH ST 11340 S STEWART AVE 11405 S NORMAL AVE 1419 W 113TH PL 10757 S GLENROY AVE 327 W 109TH ST 10940 S BISHOP ST 328 W 110TH PL 253 W 110TH PL 253 W 110TH ST 1419 W 113TH PL 253 W 110TH ST 1419 W 113TH PL 253 W 110TH ST 1419 W 110TH ST | Owned by City | POS-1 RS-3 RM-5 PMD 10 PMD 10 RS-3 RS-2 RS-3 RS-3 PMD 10 RT-4 RS-3 RS-3 RS-3 RS-3 RS-3 RS-3 RS-3 RS-3 | 33 AVONDALE 33 AVONDALE 33 ALBANY PARK 34 WEST PULLMAN 34 WEST PULLMAN 34 WEST PULLMAN 34 ROSELAND 34 WEST PULLMAN 34 ROSELAND 35 WEST PULLMAN 36 ROSELAND 37 WEST PULLMAN 37 ROSELAND 38 WEST PULLMAN 39 WEST PULLMAN 30 WEST PULLMAN 30 WEST PULLMAN 30 WEST PULLMAN 31 WEST PULLMAN 32 WEST PULLMAN 33 WEST PULLMAN 34 WEST PULLMAN 34 ROSELAND 36 ROSELAND 37 ROSELAND 38 ROSELAND 39 ROSELAND 30 ROSELAND 31 ROSELAND 31 ROSELAND 32 ROSELAND 33 ROSELAND 34 ROSELAND 34 ROSELAND 35 ROSELAND 36 ROSELAND 37 ROSELAND 38 ROSELAND 39 ROSELAND 30 ROSELAND 31 ROSELAND 31 ROSELAND 32 ROSELAND 33 ROSELAND 34 ROSELAND 35 ROSELAND 36 ROSELAND 37 ROSELAND 38 ROSELAND 39 ROSELAND 30 ROSELAND 31 ROSELAND 31 ROSELAND 32 ROSELAND 33 ROSELAND 34 ROSELAND 35 ROSELAND 36 ROSELAND 37 ROSELAND 38 ROSELAND 39 ROSELAND 30 ROSELAND 30 ROSELAND 31 ROSELAND 31 ROSELAND 32 ROSELAND 33 ROSELAND 34 ROSELAND 35 ROSELAND 36 ROSELAND 37 ROSELAND 38 ROSELAND 39 ROSELAND 30 ROSELAND 30 ROSELAND 31 ROSELAND 31 ROSELAND 32 ROSELAND 33 ROSELAND 34 ROSELAND 35 ROSELAND 36 ROSELAND 37 ROSELAND 38 ROSELAND 38 ROSELAND 39 ROSELAND 30 ROSELAND 30 ROSELAND 31 ROSELAND 31 ROSELAND 32 ROSELAND 33 ROSELAND 34 ROSELAND 35 ROSELAND 36 ROSELAND 36 ROSELAND 37 ROSELAND 38 ROSELAND | Unverified - Unverified - Unverified - Unverified - Unverified - Verified - Partially Verified - Verified - Verified - Verified - Verified - Unverified - Unverif | 11/30/1982 - 7/10/2002 - 6/2/2010 - 5/24/2013 |
| 14-31-112-001-0000 13-24-402-002-0000 13-12-316-033-0000 25-29-203-002-0000 25-28-101-033-0000 25-28-101-033-0000 25-28-101-033-0000 25-28-101-033-0000 25-28-116-015-0000 25-28-116-015-0000 25-28-116-015-0000 25-28-116-015-0000 25-28-102-0000 25-28-102-0000 25-28-102-0000 25-28-102-0000 25-28-102-0000 25-28-102-00000 25-28-102-0000 25-28-102-0000 25-28-102-0000 25-28-102-0000 25-28-102-0000 25-28-102-0000 25-28-102-0000 25-16-215-017-0000 25-16-215-017-0000 25-16-215-017-0000 25-16-215-017-0000 25-11-302-00000 25-20-112-00000 25-11-302-000000 25-11-302-00100000 25-11-302-00100000000000000000000000000000 | 2346 W PALMER ST 2554 W BELMONT AVE 3012 N ALBANY AVE 4815 N SACRAMENTO AVE 915 W 120TH ST 12130 S GREEN ST 11934 S UNION AVE 334 W 104TH PL 147 W 118TH ST 12137 S HALSTED ST 11119 S ASHLAND AVE 321 W 111TH PL 850 W 122ND ST 342 W 110TH PL 12111 S GREEN ST 640 W 120TH ST 11928 S STEWART AVE 12020 S LOWE AVE 12014 S LOWE AVE 12014 S LOWE AVE 12014 S LOWE AVE 10538 S PERRY AVE 311 W 105TH PL 342 W 109TH ST 11340 S STEWART AVE 149 W 113TH PL 10757 S GLENROY AVE 327 W 109TH ST 10917 S WENTWORTH AVE 29 W 112TH ST 10917 S WENTWORTH AVE 29 W 112TH ST 1040 S BISHOP ST 328 W 110TH PL 253 W 110TH ST 1419 W 110TH ST 348 W 105TH ST 149 W 110TH ST 1419 S PARNELL AVE 11841 S GREEN ST 126 W 111TH ST 1255 W 119TH ST 12138 S UNION AVE | Owned by City - | POS-1 RS-3 RM-5 PMD 10 PMD 10 RS-3 RS-2 RS-3 PMD 10 RS-3 PMD 10 RS-3 PMD 10 RS-3 RS-3 RS-3 RS-3 RS-3 RS-2 RS-2 RS-2 RS-2 RS-2 RS-2 RS-2 RS-2 | 33 AVONDALE 33 AVONDALE 33 AVONDALE 34 AVONDALE 34 AVONDALE 34 MEST PULLMAN 34 WEST PULLMAN 36 WEST PULLMAN 37 WEST PULLMAN 38 WEST PULLMAN 39 WEST PULLMAN 30 WEST PULLMAN 30 WEST PULLMAN 31 WEST PULLMAN 32 WEST PULLMAN 34 WEST PULLMAN 34 ROSELAND 34 MORGAN PARK 35 MORGAN PARK 36 MORGAN PARK 36 MORGAN PARK 37 ROSELAND 38 ROSELAND 39 ROSELAND 31 ROSELAND 31 ROSELAND 31 ROSELAND 32 ROSELAND 34 ROSELAND 34 ROSELAND 35 ROSELAND 36 ROSELAND 37 ROSELAND 38 ROSELAND 39 ROSELAND 31 ROSELAND 31 ROSELAND 32 ROSELAND 34 ROSELAND 34 ROSELAND 35 ROSELAND 36 ROSELAND 37 ROSELAND 38 ROSELAND 39 ROSELAND 31 ROSELAND 31 ROSELAND 31 ROSELAND 32 ROSELAND 33 ROSELAND 34 ROSELAND 34 ROSELAND 36 ROSELAND 37 ROSELAND 38 ROSELAND 38 ROSELAND 39 ROSELAND 30 ROSELAND 31 ROSELAND 31 ROSELAND 32 ROSELAND 33 ROSELAND 34 ROSELAND 35 ROSELAND 36 ROSELAND 37 ROSELAND 38 ROSELAND 39 ROSELAND 30 ROSELAND 31 ROSELAND 31 ROSELAND 32 ROSELAND 33 ROSELAND 34 ROSELAND 34 ROSELAND 35 ROSELAND 36 ROSELAND 37 ROSELAND 38 ROSELAND 39 ROSELAND 30 ROSELAND 30 ROSELAND 31 ROSELAND 31 ROSELAND 32 ROSELAND 33 ROSELAND 34 ROSELAND 34 ROSELAND 35 ROSELAND 36 ROSELAND 37 ROSELAND 38 ROSELAND 38 ROSELAND 39 ROSELAND 30 ROSELAND 30 ROSELAND 31 ROSELAND 31 ROSELAND 32 ROSELAND 33 ROSELAND 34 ROSELAND 34 ROSELAND 35 ROSELAND 36 ROSELAND 37 ROSELAND 38 ROSELAND 38 ROSELAND 39 ROSELAND 30 ROSELAND 30 ROSELAND 30 ROSELAND 31 ROSELAND 31 ROSELAND 31 ROSELAND 31 ROSELAND 32 ROSELAND 34 ROSELAND | Unverified Unverified Unverified Unverified Verified Verified Verified Verified Unverified Verified Verifi | 11/30/1982 - 7/10/2002 - 6/2/2010 - 5/24/2013 |
| 14-31-112-001-0000 13-24-402-002-0000 13-12-4102-002-0000 13-12-316-033-0000 25-29-203-002-0000 25-28-101-033-0000 25-18-101-33-0000 25-18-101-33-0000 25-18-101-0000 25-28-116-015-0000 25-28-116-015-0000 25-29-209-036-0000 25-28-102-030-0000 25-28-102-030-0000 25-28-102-030-0000 25-28-102-030-0000 25-28-102-030-0000 25-28-102-030-0000 25-28-110-030-0000 25-28-110-030-0000 25-28-110-030-0000 25-16-214-041-0000 25-16-214-041-0000 25-16-214-041-0000 25-16-214-041-0000 25-16-214-041-0000 25-16-214-041-0000 25-16-214-041-0000 25-16-214-041-0000 25-16-214-041-0000 25-16-217-302-009-0000 25-16-415-012-0000 25-16-415-012-0000 25-16-415-012-0000 25-16-415-012-0000 25-16-415-012-0000 25-16-415-012-0000 25-16-415-012-0000 25-16-415-012-0000 25-16-415-012-0000 25-16-415-012-0000 25-16-415-012-0000 25-16-415-012-0000 25-16-428-012-0000 25-16-428-012-0000 25-16-428-012-0000 25-16-428-012-0000 25-16-428-012-0000 25-16-428-012-0000 25-16-428-012-0000 25-28-117-012-0000 25-28-117-012-00000 25-28-117-012-00000 25-28-117-012-00000 25-28-117-012-00000 25-28-117-012-00000 25-28-117-012-000000 25-28-117-012-000000 25-28-117-012-0000000000000000000000000000000 | 2346 W PALMER ST 2554 W BELMONT AVE 3012 N ALBANY AVE 4815 N SACRAMENTO AVE 915 W 120TH ST 12130 5 GREEN ST 11934 S UNION AVE 334 W 104TH PL 147 W 118TH ST 12137 S HALSTED ST 11119 S ASHLAND AVE 321 W 111TH PL 850 W 122ND ST 342 W 110TH PL 12111 5 GREEN ST 640 W 120TH ST 11928 S STEWART AVE 12020 S LOWE AVE 12014 S LOWE AVE 12014 S LOWE AVE 12014 S LOWE AVE 1311 W 106TH PL 342 W 109TH ST 11340 S STEWART AVE 1419 S STEWART AVE 1 | Owned by City | POS-1 RS-3 RM-5 PMD 10 PMD 10 RS-3 RS-2 RS-3 PMD 10 RT-4 RS-3 PMD 10 RT-4 RS-3 RS-3 RS-3 RS-3 RS-2 RS-2 RS-2 RS-2 RS-2 RS-2 RS-2 RS-2 | 33 AVONDALE 33 AVONDALE 33 AVONDALE 34 AVONDALE 34 AVONDALE 35 ALBANY PARK 34 WEST PULLMAN 34 ROSELAND 36 ROSELAND 37 ROSELAND 38 ROSELAND 39 ROSELAND 30 ROSELAND 31 ROSELAND 32 ROSELAND 34 ROSELAND 35 ROSELAND 36 ROSELAND 37 ROSELAND 38 ROSELAND 39 ROSELAND 30 ROSELAND 31 ROSELAND 32 ROSELAND 34 ROSELAND 35 ROSELAND 36 ROSELAND 37 ROSELAND 38 ROSELAND 39 ROSELAND 30 ROSELAND 31 ROSELAND 32 ROSELAND 33 ROSELAND 34 ROSELAND 35 ROSELAND 36 ROSELAND 37 ROSELAND 38 ROSELAND 39 ROSELAND 30 ROSELAND 31 ROSELAND 31 ROSELAND 32 ROSELAND 33 ROSELAND 34 ROSELAND 34 ROSELAND 35 ROSELAND 36 ROSELAND 37 ROSELAND 38 ROSELAND 39 ROSELAND 30 ROSELAND 30 ROSELAND 31 ROSELAND 32 ROSELAND 33 ROSELAND 34 ROSELAND 34 ROSELAND 35 ROSELAND 36 ROSELAND 37 ROSELAND 38 ROSELAND 39 ROSELAND 30 ROSELAND 30 ROSELAND 31 ROSELAND 32 ROSELAND 33 ROSELAND 34 ROSELAND 35 ROSELAND 36 ROSELAND 37 ROSELAND 38 ROSELAND 39 ROSELAND 30 ROSELAND 30 ROSELAND 31 ROSELAND 32 ROSELAND 33 ROSELAND 34 ROSELAND 35 ROSELAND 36 ROSELAND 37 ROSELAND 38 ROSELAND 39 ROSELAND 30 ROSELAND 30 ROSELAND 30 ROSELAND 31 ROSELAND 32 ROSELAND 33 ROSELAND 34 ROSELAND 35 ROSELAND 36 ROSELAND 37 ROSELAND 38 ROSELAND 38 ROSELAND 39 ROSELAND 30 ROSELAND 30 ROSELAND 30 ROSELAND 31 ROSELAND 32 ROSELAND 34 ROSELAND 34 ROSELAND 35 ROSELAND 36 ROSELAND 36 ROSELAND 37 ROSELAND 38 ROSELAND 38 ROSELAND 39 ROSELAND 30 ROSELAND 30 ROSELAND 30 ROSELAND 31 ROSELAND 31 ROSELAND 32 ROSELAND 34 ROSELAND 36 ROSELAND 37 ROSELAND 38 ROSELAND 38 ROSELAND 39 ROSELAND 30 ROSELAND 31 ROSELAND 32 ROSELAND 34 ROSELAND 36 ROSELAND 37 ROSELAND 38 ROSELAND 38 ROSELAND 38 ROSELAND 38 ROSELAND 38 ROSELAND 38 ROSELAND 39 ROSELAND | Unverified Unverified Unverified Verified Verified Verified Verified Verified Verified Unverified Verified Verified Verified Verified Verified Verified Unverified Unverified Unverified Unverified Verified Verified Verified Unverified Unverified Unverified Unverified Verified Verified Unverified U | 11/30/1982 - 7/10/2002 - 6/2/2010 - 5/24/2013 |
| 14-31-112-001-0000 13-24-402-002-0000 13-12-316-033-0000 25-29-203-002-0000 25-29-209-047-0000 25-28-101-033-0000 25-16-206-036-0000 25-28-116-015-0000 25-28-116-015-0000 25-28-116-015-0000 25-29-209-036-0000 25-29-209-036-0000 25-28-102-038-0000 25-28-102-038-0000 25-28-102-038-0000 25-28-102-038-0000 25-28-110-043-0000 25-28-110-043-0000 25-28-110-043-0000 25-16-131-010-0000 25-16-131-010-0000 25-16-131-010-0000 25-16-131-010-0000 25-16-131-010-0000 25-16-131-010-0000 25-16-131-010-0000 25-16-131-010-0000 25-16-131-010-0000 25-16-131-010-0000 25-16-131-010-0000 25-16-131-010-0000 25-16-131-010-0000 25-16-131-010-0000 25-16-131-010-0000 25-16-131-010-0000 25-16-131-010-0000 25-16-131-010-0000 25-16-131-010-0000 25-16-131-010-0000 25-16-131-010-0000 25-16-131-010-0000 25-16-131-010-0000 25-16-131-010-0000 25-16-131-010-0000 25-16-131-010-0000 25-16-131-00000 25-16-131-00000 25-16-131-00000 25-16-131-000000 25-16-131-0000000 25-16-131-00000000000000000000000000000000 | 2346 W PALMER ST 2554 W BELMONT AVE 3012 N ALBANY AVE 4815 N SACRAMENTO AVE 915 W 120TH ST 12130 S GREEN ST 11934 S UNION AVE 334 W 104TH PL 147 W 118TH ST 12137 S HALSTED ST 11119 S ASHLAND AVE 321 W 111TH PL 850 W 122ND ST 342 W 10TH PL 12111 S GREEN ST 640 W 120TH ST 11928 S STEWART AVE 12020 S LOWE AVE 12014 S LOWE AVE 12014 S LOWE AVE 10538 S PERRY AVE 311 W 106TH PL 342 W 109TH ST 11340 S STEWART AVE 11405 S NORMAL AVE 1419 W 113TH PL 10757 S GLENROY AVE 327 W 109TH ST 10940 S BISHOP ST 328 W 110TH PL 253 W 110TH ST 1419 W 113TH PL 253 W 110TH ST 1419 W 113TH PL 1575 S GLENROY AVE 327 W 109TH ST 10940 S BISHOP ST 328 W 110TH PL 253 W 110TH ST 1419 W 113TH ST 10940 S BISHOP ST 328 W 110TH PL 253 W 110TH ST 1419 W 110TH ST | Owned by City | POS-1 RS-3 RM-5 PMD 10 PMD 10 RS-3 RS-2 RS-3 RS-3 PMD 10 RT-4 RS-3 RS-3 RS-3 RS-3 RS-3 RS-3 RS-3 RS-3 | 33 AVONDALE 33 AVONDALE 33 ALBANY PARK 34 WEST PULLMAN 34 WEST PULLMAN 34 WEST PULLMAN 34 ROSELAND 34 WEST PULLMAN 34 ROSELAND 35 WEST PULLMAN 36 ROSELAND 37 WEST PULLMAN 37 ROSELAND 38 WEST PULLMAN 39 WEST PULLMAN 30 WEST PULLMAN 30 WEST PULLMAN 31 WEST PULLMAN 32 WEST PULLMAN 33 WEST PULLMAN 34 WEST PULLMAN 34 ROSELAND 36 ROSELAND 37 ROSELAND 38 ROSELAND 39 ROSELAND 30 ROSELAND 31 ROSELAND 31 ROSELAND 32 ROSELAND 33 ROSELAND 34 ROSELAND 35 ROSELAND 36 ROSELAND 37 ROSELAND 38 ROSELAND 39 ROSELAND 30 ROSELAND 31 ROSELAND 31 ROSELAND 32 ROSELAND 33 ROSELAND 34 ROSELAND 35 ROSELAND 36 ROSELAND 37 ROSELAND 38 ROSELAND 39 ROSELAND 30 ROSELAND 30 ROSELAND 31 ROSELAND 32 ROSELAND 33 ROSELAND 34 ROSELAND 35 ROSELAND 36 ROSELAND 37 ROSELAND 38 ROSELAND 39 ROSELAND 30 ROSELAND 30 ROSELAND 31 ROSELAND 31 ROSELAND 32 ROSELAND 33 ROSELAND 34 ROSELAND 35 ROSELAND 36 ROSELAND 37 ROSELAND 38 ROSELAND 39 ROSELAND 30 ROSELAND 30 ROSELAND 31 ROSELAND 31 ROSELAND 32 ROSELAND 33 ROSELAND 34 ROSELAND 35 ROSELAND 36 ROSELAND 37 ROSELAND 37 ROSELAND 38 ROSELAND 39 ROSELAND 39 ROSELAND 30 ROSELAND 30 ROSELAND 31 ROSELAND 32 ROSELAND 33 ROSELAND 34 ROSELAND 35 ROSELAND 36 ROSELAND 37 ROSELAND 38 ROSELAND 39 ROSELAND 30 ROSELAND 30 ROSELAND 30 ROSELAND 31 ROSELAND 31 ROSELAND 32 ROSELAND 34 ROSELAND 35 ROSELAND 36 ROSELAND 37 ROSELAND 38 ROSELAND 39 ROSELAND 30 ROSELAND 30 ROSELAND 30 ROSELAND 31 ROSELAND 32 ROSELAND 33 ROSELAND 34 ROSELAND 34 ROSELAND 35 ROSELAND 36 ROSELAND 37 ROSELAND 38 ROSELAND 38 ROSELAND 39 ROSELAND 30 ROSELAND 30 ROSELAND 30 ROSELAND 31 ROSELAND 31 ROSELAND 32 ROSELAND 34 ROSELAND 34 ROSELAND 34 ROSELAND 35 ROSELAND 36 ROSELAND 37 ROSELAND 38 ROSELAND 38 ROSELAND 38 ROSELAND 39 ROSELAND 30 ROSELAND 31 ROSE | Unverified Unverified Unverified Verified Verified Verified Unverified Verified Verified Verified Unverified Verified Verified Verified Verified Verified Verified Verified Unverified Unverified Unverified Verified Verified Verified Unverified Unverified Unverified Unverified Verified Verified Unverified Unv | 11/30/1982 - 7/10/2002 - 6/2/2010 - 5/24/2013 |
| 14-31-112-001-0000 13-24-402-002-0000 13-12-316-033-0000 25-29-203-002-0000 25-28-101-033-0000 25-28-101-033-0000 25-28-101-033-0000 25-28-101-033-0000 25-28-101-033-0000 25-28-116-015-0000 25-28-116-015-0000 25-28-116-015-0000 25-28-116-015-0000 25-28-101-030-0000 25-28-101-030-0000 25-28-101-030-0000 25-28-101-030-0000 25-28-101-030-0000 25-28-101-030-0000 25-28-101-030-0000 25-28-101-030-0000 25-28-101-030-0000 25-28-101-030-0000 25-28-101-030-0000 25-28-101-030-0000 25-28-11-030-0000 25-28-11-030-00000 25-28-11-030-00000 25-28-11-030-00000 25-28-11-030-00000 25-28-11-030-00000 25-28-11-030-00000 25-28-11-030-00000 25-28-11-030-0000000000000000000000000000000 | 2346 W PALMER ST 2554 W BELMONT AVE 3012 N ALBANY AVE 4815 N SACRAMENTO AVE 915 W 120TH ST 12130 S GREEN ST 11934 S UNION AVE 334 W 104TH PL 147 W 118TH ST 12137 S HALSTED ST 11119 S ASHLAND AVE 321 W 111TH PL 850 W 122ND ST 342 W 110TH PL 12111 S GREEN ST 640 W 120TH ST 11928 S STEWART AVE 12020 S LOWE AVE 12014 S LOWE AVE 12014 S LOWE AVE 12014 S LOWE AVE 10538 S PERRY AVE 311 W 105TH PL 342 W 109TH ST 11340 S STEWART AVE 1419 W 113TH PL 10757 S GLENROY AVE 327 W 109TH ST 10917 S WENTWORTH AVE 29 W 112TH ST 10917 S WENTWORTH AVE 29 W 112TH ST 10410 S BISHOP ST 328 W 110TH PL 253 W 110TH ST 1419 W 110TH ST 348 W 105TH ST 1419 W 110TH ST 1419 S SINION AVE 638 W 120TH ST 12138 S UNION AVE 638 W 120TH ST 11939 S UNION AVE | Owned by City - | POS-1 RS-3 RM-5 PMD 10 PMD 10 RS-3 RS-2 RS-3 RS-3 PMD 10 RS-3 PMD 10 RS-3 RS-3 RS-3 RS-3 RS-3 RS-2 RS-2 RS-2 RS-2 RS-2 RS-2 RS-2 RS-2 | 33 AVONDALE 33 AVONDALE 33 AVONDALE 33 ALBANY PARK 34 WEST PULLMAN 36 WEST PULLMAN 37 WEST PULLMAN 38 WEST PULLMAN 39 WEST PULLMAN 30 WEST PULLMAN 30 WEST PULLMAN 31 WEST PULLMAN 32 WEST PULLMAN 33 WEST PULLMAN 34 WEST PULLMAN 34 ROSELAND 34 ROSELAND 34 ROSELAND 35 ROSELAND 36 MORGAN PARK 37 MORGAN PARK 38 MORGAN PARK 39 MORGAN PARK 30 ROSELAND 31 ROSELAND 32 MORGAN PARK 34 ROSELAND 34 ROSELAND 35 ROSELAND 36 ROSELAND 37 ROSELAND 38 ROSELAND 39 ROSELAND 30 ROSELAND 31 ROSELAND 31 ROSELAND 32 ROSELAND 34 ROSELAND 34 ROSELAND 35 ROSELAND 36 ROSELAND 37 ROSELAND 38 ROSELAND 39 ROSELAND 30 ROSELAND 31 ROSELAND 31 ROSELAND 32 ROSELAND 33 ROSELAND 34 ROSELAND 34 ROSELAND 35 ROSELAND 36 ROSELAND 37 ROSELAND 38 ROSELAND 39 ROSELAND 30 ROSELAND 31 ROSELAND 31 ROSELAND 32 ROSELAND 33 ROSELAND 34 ROSELAND 35 ROSELAND 36 ROSELAND 37 ROSELAND 38 ROSELAND 39 ROSELAND 30 ROSELAND 31 ROSELAND 31 ROSELAND 32 ROSELAND 33 ROSELAND 34 ROSELAND 35 ROSELAND 36 ROSELAND 37 ROSELAND 38 ROSELAND 39 ROSELAND 30 ROSELAND 30 ROSELAND 31 ROSELAND 32 ROSELAND 33 ROSELAND 34 ROSELAND 35 ROSELAND 36 ROSELAND 37 ROSELAND 38 ROSELAND 39 ROSELAND 30 ROSELAND 30 ROSELAND 31 ROSELAND 32 ROSELAND 33 ROSELAND 34 ROSELAND 34 ROSELAND 35 ROSELAND 36 ROSELAND 37 ROSELAND 38 ROSELAND 39 ROSELAND 30 ROSELAND 30 ROSELAND 31 ROSELAND 32 ROSELAND 34 ROSELAND 34 ROSELAND 35 ROSELAND 36 ROSELAND 37 ROSELAND 38 ROSELAND 39 ROSELAND 30 ROSELAND 30 ROSELAND 30 ROSELAND 31 ROSELAND 32 ROSELAND 34 ROSELAND 34 ROSELAND 34 ROSELAND 35 ROSELAND 36 ROSELAND 37 ROSELAND 38 ROSELAND 39 ROSELAND 30 ROSELAND 30 ROSELAND 30 ROSELAND 31 ROSELAND 34 ROSELAND 34 ROSELAND 34 ROSELAND 36 ROSELAND 37 ROSELAND 38 ROSELAND 38 ROSELAND 39 ROSELAND 30 ROSELAND 30 ROSELAND 30 ROSELAND 31 ROSELAND 34 ROSELAND 34 ROSELAND 34 ROSELAND 36 ROSELAND 37 ROSELAND 38 ROSELAND 38 ROSELAND 39 ROSELAND 30 R | Unverified Unverified Unverified Verified Verified Verified Verified Verified Verified Verified Unverified Unv | 11/30/1982 - 7/10/2002 - 6/2/2010 - 5/24/2013 |
| 14-31-112-001-0000 13-24-402-002-0000 13-12-316-033-0000 25-29-203-002-0000 25-28-101-033-0000 25-28-101-033-0000 25-28-101-035-0000 25-28-101-035-0000 25-28-101-035-0000 25-28-101-035-0000 25-28-101-035-0000 25-28-101-035-0000 25-28-101-035-0000 25-28-101-035-0000 25-28-101-035-0000 25-28-101-035-0000 25-28-101-035-0000 25-28-101-035-0000 25-28-101-035-0000 25-28-101-035-0000 25-101-035-0000 25-101-035-0000 25-101-035-0000 25-101-035-0000 25-101-035-0000 25-101-035-0000 25-101-035-0000 25-101-035-0000 25-101-035-0000 25-101-035-0000 25-101-035-0000 25-101-035-0000 25-101-035-0000 25-101-035-0000 25-101-035-0000 25-101-035-0000 25-101-035-0000 25-101-035-00000 25-101-035-00000 25-101-035-00000 25-101-035-00000 25-101-035-00000 25-101-035-00000 25-101-035-000000 25-101-035-000000000000000000000000000000 | 2346 W PALMER ST 2554 W BELMONT AVE 3012 N ALBANY AVE 4815 N SACRAMENTO AVE 915 W 120TH ST 12130 S GREEN ST 11934 S UNION AVE 334 W 104TH PL 147 W 118TH ST 12137 S HALSTED ST 11119 S ASHLAND AVE 321 W 111TH PL 850 W 122ND ST 342 W 110TH PL 12111 S GREEN ST 640 W 120TH ST 11928 S STEWART AVE 12020 S LOWE AVE 12014 S LOWE AVE 12014 S LOWE AVE 12014 S LOWE AVE 12014 S LOWE AVE 11313 W 106TH PL 312 W 109TH ST 11340 S STEWART AVE 1419 W 113TH PL 10757 S GLENROY AVE 327 W 109TH ST 10917 S WENTWORTH AVE 29 W 112TH ST 10940 S BISHOP ST 328 W 110TH PL 253 W 110TH PL 253 W 110TH ST 330 W 105TH ST 1419 W 110TH ST 330 W 105TH ST 11950 S PARNELL AVE 11841 S GREEN ST 226 W 111TH ST 355 W 119TH ST 12138 S UNION AVE 638 W 120TH ST | Owned by City | POS-1 RS-3 RM-5 PMD 10 PMD 10 RS-3 RS-2 RS-3 PMD 10 RT-4 RS-3 PMD 10 RT-4 RS-3 RS-3 RS-3 RS-3 RS-2 RS-2 RS-2 RS-2 RS-2 RS-2 RS-2 RS-2 | 33 AVONDALE 33 AVONDALE 33 ALBANY PARK 34 WEST PULLMAN 36 WEST PULLMAN 37 WEST PULLMAN 38 WEST PULLMAN 39 WEST PULLMAN 30 WEST PULLMAN 30 WEST PULLMAN 31 WEST PULLMAN 32 WEST PULLMAN 34 ROSELAND 34 ROSELAND 35 ROSELAND 36 ROSELAND 37 ROSELAND 38 ROSELAND 39 ROSELAND 30 WEST PULLMAN 30 WEST PULLMAN 31 WEST PULLMAN 32 WEST PULLMAN 34 WORGAN PARK 35 ROSELAND 36 ROSELAND 37 ROSELAND 38 WEST PULLMAN 39 WEST PULLMAN 30 WEST PULLMAN 31 WEST PULLMAN 32 WEST PULLMAN 33 WEST PULLMAN 34 WEST PULLMAN | Unverified Unverified Unverified Verified Verified Verified Verified Unverified Unverified Verified Verified Unverified U | 11/30/1982 - 7/10/2002 - 6/2/2010 - 5/24/2013 |
| 14-31-112-001-0000 13-24-402-002-0000 13-12-316-033-0000 25-29-209-047-0000 25-28-101-033-0000 25-28-209-047-0000 25-28-101-033-0000 25-16-206-036-0000 25-28-116-015-0000 25-28-116-015-0000 25-29-209-036-0000 25-29-209-036-0000 25-28-102-038-0000 25-28-102-038-0000 25-28-102-038-0000 25-28-102-038-0000 25-28-102-038-0000 25-28-110-030-0000 25-28-110-030-0000 25-28-110-030-0000 25-28-110-030-0000 25-28-110-030-0000 25-16-215-017-0000 25-16-215-017-0000 25-16-215-017-0000 25-16-215-017-0000 25-16-215-019-0000 25-16-215-019-0000 25-16-415-012-0000 25-16-415-012-0000 25-16-415-012-0000 25-16-415-012-0000 25-16-415-012-0000 25-16-415-012-0000 25-16-415-012-0000 25-16-415-012-0000 25-16-415-012-0000 25-16-415-012-0000 25-16-428-031-0000 25-16-26-099-0000 25-16-28-104-039-0000 25-28-110-410-0000 25-28-110-410-0000 25-28-110-410-0000 25-28-110-410-0000 25-28-110-410-0000 25-28-110-410-0000 25-28-110-410-0000 25-28-110-410-0000 25-28-110-410-0000 25-28-110-410-0000 25-28-110-410-0000 25-28-110-410-0000 25-28-110-410-0000 25-28-110-410-0000 25-28-110-410-0000 25-28-110-410-0000 25-28-110-410-0000 25-28-110-410-0000 25-28-110-410-0000 25-28-110-410-0000 25-28-110-410-0000 25-28-110-410-0000 25-28-110-410-0000 25-28-110-410-0000 25-28-110-410-0000 25-28-110-410-0000 25-28-110-410-0000 25-28-110-410-0000 25-28-110-410-0000 25-28-110-410-0000 25-28-110-410-0000 25-28-110-410-0000 25-28-110-410-0000 25-28-110-410-0000 25-28-110-410-0000 25-28-110-410-0000 25-28-110-410-0000 25-28-110-410-0000 25-28-110-410-0000 25-28-110-410-0000 25-28-110-410-0000 25-28-110-410-0000 25-28-110-410-0000 25-28-110-410-0000 25-28-110-410-0000 25-28-110-410-0000 25-28-110-410-0000 25-28-110-410-0000 25-28-110-410-0000 25-28-110-410-0000 25-28-110-410-0000 | 2346 W PALMER ST 2554 W BELMONT AVE 3012 N ALBANY AVE 4815 N SACRAMENTO AVE 915 W 120TH ST 12130 S GREEN ST 11934 S UNION AVE 334 W 104TH PL 147 W 118TH ST 12137 S HALSTED ST 11119 S ASHLAND AVE 321 W 111TH PL 850 W 122ND ST 342 W 107TH PL 12111 S GREEN ST 640 W 120TH ST 11928 S STEWART AVE 12020 S LOWE AVE 12014 S LOWE AVE 12014 S LOWE AVE 12015 S STEWART AVE 1419 W 105TH PL 144 W 109TH ST 11340 S STEWART AVE 1419 W 113TH PL 10757 S GLENROY AVE 327 W 109TH ST 10917 S WENTWORTH AVE 29 W 112TH ST 10940 S BISHOP ST 328 W 110TH PL 253 W 110TH ST 1419 W 113TH ST 1340 S GREEN ST 264 W 111TH ST 1350 W 105TH ST 1419 W 113TH ST 10940 S BISHOP ST 328 W 110TH ST 1419 W 110TH ST | Owned by City - | POS-1 RS-3 RM-5 PMD 10 PMD 10 RS-3 RS-2 RS-3 PMD 10 RT-4 RS-3 PMD 10 RT-4 RS-3 RS-3 RS-3 RS-3 RS-3 RS-3 RS-2 RS-2 RT-4 RS-3 RS-3 RS-3 RS-3 RS-3 RS-3 RS-3 RS-3 | 33 AVONDALE 33 AVONDALE 33 AVONDALE 34 AVONDALE 34 AVONDALE 34 AVONDALE 34 WEST PULLMAN 36 WEST PULLMAN 37 WEST PULLMAN 38 WEST PULLMAN 39 WEST PULLMAN 30 WEST PULLMAN 30 WEST PULLMAN 31 WEST PULLMAN 32 WEST PULLMAN 34 ROSELAND 34 ROSELAND 34 ROSELAND 34 ROSELAND 34 ROSELAND 34 ROSELAND 34 MORGAN PARK 35 MORGAN PARK 36 MORGAN PARK 37 MORGAN PARK 38 MORGAN PARK 39 MORGAN PARK 30 ROSELAND 31 ROSELAND 32 ROSELAND 34 ROSELAND 34 ROSELAND 35 ROSELAND 36 ROSELAND 37 ROSELAND 38 ROSELAND 39 MORGAN PARK 39 ROSELAND 30 MORGAN PARK 30 ROSELAND 31 MORGAN PARK 31 ROSELAND 32 MORGAN PARK 33 ROSELAND 34 MORGAN PARK 36 ROSELAND 37 ROSELAND 38 MORGAN PARK 39 ROSELAND 30 MORGAN PARK 31 ROSELAND 31 MORGAN PARK 32 ROSELAND 33 MORGAN PARK 34 ROSELAND 34 WEST PULLMAN | Unverified Unverified Unverified Verified Verified Verified Verified Verified Verified Verified Verified Unverified Unver | 11/30/1982 - 7/10/2002 - 6/2/2010 - 5/24/2013 |
| 14-31-112-001-0000 13-24-402-002-0000 13-12-316-033-0000 25-29-203-002-0000 25-28-101-033-0000 25-28-101-033-0000 25-28-101-035-0000 25-28-101-035-0000 25-28-101-035-0000 25-28-101-035-0000 25-28-101-035-0000 25-28-101-035-0000 25-28-101-035-0000 25-28-101-035-0000 25-28-101-035-0000 25-28-101-035-0000 25-28-101-035-0000 25-28-101-035-0000 25-28-101-035-0000 25-28-101-035-0000 25-101-035-0000 25-101-035-0000 25-101-035-0000 25-101-035-0000 25-101-035-0000 25-101-035-0000 25-101-035-0000 25-101-035-0000 25-101-035-0000 25-101-035-0000 25-101-035-0000 25-101-035-0000 25-101-035-0000 25-101-035-0000 25-101-035-0000 25-101-035-0000 25-101-035-0000 25-101-035-00000 25-101-035-00000 25-101-035-00000 25-101-035-00000 25-101-035-00000 25-101-035-00000 25-101-035-000000 25-101-035-000000000000000000000000000000 | 2346 W PALMER ST 2554 W BELMONT AVE 3012 N ALBANY AVE 4815 N SACRAMENTO AVE 915 W 120TH ST 12130 S GREEN ST 11934 S UNION AVE 334 W 104TH PL 147 W 118TH ST 12137 S HALSTED ST 11119 S ASHLAND AVE 321 W 111TH PL 850 W 122ND ST 342 W 110TH PL 12111 S GREEN ST 640 W 120TH ST 11928 S STEWART AVE 12020 S LOWE AVE 12014 S LOWE AVE 12014 S LOWE AVE 12014 S LOWE AVE 12014 S LOWE AVE 11313 W 106TH PL 312 W 109TH ST 11340 S STEWART AVE 1419 W 113TH PL 10757 S GLENROY AVE 327 W 109TH ST 10917 S WENTWORTH AVE 29 W 112TH ST 10940 S BISHOP ST 328 W 110TH PL 253 W 110TH PL 253 W 110TH ST 330 W 105TH ST 1419 W 110TH ST 330 W 105TH ST 11950 S PARNELL AVE 11841 S GREEN ST 226 W 111TH ST 355 W 119TH ST 12138 S UNION AVE 638 W 120TH ST | Owned by City | POS-1 RS-3 RM-5 PMD 10 PMD 10 RS-3 RS-2 RS-3 PMD 10 RT-4 RS-3 PMD 10 RT-4 RS-3 RS-3 RS-3 RS-3 RS-2 RS-2 RS-2 RS-2 RS-2 RS-2 RS-2 RS-2 | 33 AVONDALE 33 AVONDALE 33 ALBANY PARK 34 WEST PULLMAN 36 WEST PULLMAN 37 WEST PULLMAN 38 WEST PULLMAN 39 WEST PULLMAN 30 WEST PULLMAN 30 WEST PULLMAN 31 WEST PULLMAN 32 WEST PULLMAN 34 ROSELAND 34 ROSELAND 35 ROSELAND 36 ROSELAND 37 ROSELAND 38 ROSELAND 39 ROSELAND 30 WEST PULLMAN 30 WEST PULLMAN 31 WEST PULLMAN 32 WEST PULLMAN 34 WORGAN PARK 35 ROSELAND 36 ROSELAND 37 ROSELAND 38 WEST PULLMAN 39 WEST PULLMAN 30 WEST PULLMAN 31 WEST PULLMAN 32 WEST PULLMAN 33 WEST PULLMAN 34 WEST PULLMAN | Unverified Unverified Unverified Verified Verified Verified Verified Unverified Unverified Verified Verified Unverified U | 11/30/1982 - 7/10/2002 - 6/2/2010 - 5/24/2013 |

| 25-29-210-032-0000 25-28-125-021-0000 | | | | | | |
|----------------------------------------------------------------------------------------------------------------------------------------------------------------------------------------------------------------------------------------------------------------------------------------------------------------------------------------------------------------------------------------------------------------------------------------------------------------------------------------------------------------------------------------------------------------------------------------------------------------------------------------------------------------------------------------------------------------------------------------------------------------------------------------------------------------------------------------------------------------------------------------------------------------------------------------------------------------------------------------------------------------------------------------------------------------------------------------------------------------------------------------------------------------------------------------------------------------------------------------------------------------------------------------------------------------------------------------------------------------------------------------------------------------------------------------------------------------------------------------------------------------------------------------------------------------------------------------------------------------------------------------------------------------------------------------------------------------------------------------------------------------------------------------------------------------------------------------------------------------------------------------------------------------------------------------------------------------|--------------------------------------------------------------------------------------------------------------------------------------------------------------------------------------------------------------------------------------------------------------------------------------------------------------------------------------------------------------------------------------------------------------------------------------------------------------------------------------------------------------------------------------------------------------------------------------------------------------------------------------------------------------------------------------------------------------------------------------------------------------------------------------------------------------------------------------------------------------------------------------------------------------------------------------------------------------------------------------------------------------------------------------------------------------------------------------------------------------------------------------------------------------------------------------------------------------------------------------------------------------------------------------------------------------------------------------------------------------------------------------------------------------------------------------------------------------------------------------------------------------------------------------------------------------------------------------------------------------------------------------------------------------------------------------------------------------------------------------------------------------------------------------------------------------------------------------------------------------------------------------------------------------------------------------------------------------------------------------------------------------------------------------------------------------------------------------------------------------------------------|---------------------------------------------------------------------------------------------------------------------------------------------------------------------------------------------------------------------------------------------------------------------------------------------------------------------------------------------------------------------------------------------------------------------------------------------------------------------------------------------------------------------------------------------------------------------------------------------------------------------------------------------------------------------------------------------------------------------------------------------------------------------------------------------------------------------------------------------------------------------------------------------------------------------------------------------------------------------------------------------------------------------------------------------------------------------------------------------------------------------------------------------------------------------------------------------------------------------------------------------------------------------------------------------------------------------------------|-----------------------------------------------------------------------------------------------------------------------------------------------------------------------------------------------------------------------------|--------------------------------------------------------------------------------------------------------------------------------------------------------------------------------------------------------------------------------------------------------------------------------------------------------------------------------------------------------------------------------------------------------------------------------------------------------------------------------------------------------------------------------------------------------------------------------------------------------------------------------------------------------------------------------------------------------------------------------------------------------------------------------------------------------------------------------------------------------------------------------------------------------------------------------------------------------------------------------------------------------------------------------------------------------------------------------------------------------------------------------------------------------------------------------------------------------------------------------------------------------------------------------------------------------------------------------------------------------------------------------------------------------------------------------------------------------------------------------------------------------------------------------------------------------------------------------------------------------------------------------------------------------------------------------------------------------------------------------------------------------------------------------------------------------------------------------------------------------------------------------------------------------------------------------------------------------------------------------------------------------------------------------------------------------------------------------------------------------------------------------|--------------------------------------------------------------------------------------------------------------------------------------------------------------------------------------------------------------------------------------------------------------------------------------------------------------------------------------------------------------------------------------------------------------------------------------------------------------------------------------------------------------------------------------------------------------------------------------------------------------------------------------------------------------------------------------------------------------------------------------------------------------------------------------------------------------------------------------------------------------------------------------------------------------------------------------------------------------------------------------------------------------------------------------------------------------------------------------------------------------------------------------------------------------------------------------------------------------------------------------------------------------------------------------------------------------------------------------------------------------------------------------------------------------------------------------------------------------------------------------------------------------------------------------------------------------------------------------------------------------------------------------------------------------------------------------------------------------------------------------------------------------------------------------------------------------------------------------------------------------------------------------------------------------------------------------------------------------------------------------------------------------------------------------------------------------------------------------------------------------------------------|----------------------------|
| 25-28-125-021-0000 | 12134 S HALSTED ST | Owned by City - | M1-1 | 34 WEST PULLMAN | Unverified - | = |
| | 12220 S UNION AVE | Owned by City - | RS-3 | 34 WEST PULLMAN | Unverified - | - |
| 25-28-101-036-0000 | 11942 S UNION AVE | Owned by City - | RS-3 | 34 WEST PULLMAN | Unverified - | - |
| 25-16-214-013-0000 | 10539 S LA SALLE ST | Owned by City - | RS-3 | 34 ROSELAND | Unverified - | - |
| 25-16-402-009-0000 | 231 W 107TH PL | Owned by City - | RS-2 | 34 ROSELAND | Unverified - | _ |
| 25-16-406-033-0000 | 10736 S STATE ST | Owned by City - | RS-3 | 34 ROSELAND | Unverified - | _ |
| 25-16-411-012-0000 | | | RS-3 | 34 ROSELAND | Unverified - | |
| | 319 W 108TH PL | Owned by City - | | | | |
| 25-21-423-025-0000 | 11832 S PRINCETON AVE | Owned by City - | RS-3 | 34 WEST PULLMAN | Unverified - | = |
| 25-21-424-010-0000 | 11823 S PRINCETON AVE | Owned by City - | RS-3 | 34 WEST PULLMAN | Unverified - | - |
| 25-16-412-015-0000 | 215 W 108TH PL | Owned by City - | RS-3 | 34 ROSELAND | Unverified - | = |
| 25-16-416-001-0000 | 257 W 109TH ST | Owned by City - | RS-3 | 34 ROSELAND | Unverified - | - |
| 25-16-202-017-0000 | 105 W 103RD ST | Owned by City - | RS-3 | 34 ROSELAND | Unverified - | - |
| 25-21-320-003-0000 | 11747 S HALSTED ST | Owned by City - | RS-2 | 34 WEST PULLMAN | Unverified - | = |
| 25-16-209-034-0000 | 29 W 104TH PL | Owned by City - | RS-3 | 34 ROSELAND | Unverified - | _ |
| 25-16-427-006-0000 | 333 W 110TH PL | Owned by City - | RS-3 | 34 ROSELAND | Unverified - | _ |
| 25-16-428-006-0000 | 243 W 110TH PL | Owned by City - | RS-3 | 34 ROSELAND | Unverified - | _ |
| 25-29-209-037-0000 | 848 W 122ND ST | Owned by City - | PMD 10 | 34 WEST PULLMAN | Unverified - | |
| | | | | | | - |
| 25-28-110-008-0000 | 12021 S UNION AVE | Owned by City - | RS-3 | 34 WEST PULLMAN | | - |
| 25-21-229-053-0000 | 63 W 114TH ST | Owned by City - | RS-3 | 34 ROSELAND | Verified | 10/8/2002 - |
| 25-19-206-017-0000 | 1601 W PRYOR AVE | Owned by City - | RM-5 | 34 MORGAN PARK | Verified | 9/28/1996 - |
| 25-28-110-022-0000 | 643 W 120TH ST | Owned by City - | RT-4 | 34 WEST PULLMAN | Verified | 8/18/1999 - |
| 25-29-209-045-0000 | 12152 S GREEN ST | Owned by City - | PMD 10 | 34 WEST PULLMAN | Unverified - | - |
| 25-28-104-024-0000 | 558 W 120TH ST | Owned by City - | RT-4 | 34 WEST PULLMAN | Unverified - | - |
| 25-28-101-040-0000 | 11958 S UNION AVE | Owned by City - | RT-4 | 34 WEST PULLMAN | Unverified - | - |
| 25-28-109-002-0000 | 723 W 120TH ST | Owned by City - | RS-3 | 34 WEST PULLMAN | Unverified - | _ |
| 25-28-109-018-0000 | 12028 S UNION AVE | Owned by City - | RS-3 | 34 WEST PULLMAN | Unverified - | |
| | | | | | | - |
| 25-28-110-002-0000 | 653 W 120TH ST | Owned by City - | RT-4 | 34 WEST PULLMAN | Onvernica | = |
| 25-29-118-007-0000 | 12257 S ELIZABETH ST | Owned by City - | RS-2 | 34 WEST PULLMAN | Unverified - | - |
| 25-28-111-005-0000 | 12013 S LOWE AVE | Owned by City - | RS-3 | 34 WEST PULLMAN | Unverified - | = |
| 25-28-118-007-0000 | 12119 S UNION AVE | Owned by City - | RS-3 | 34 WEST PULLMAN | Unverified - | - |
| 25-17-320-010-0000 | 1235 W 109TH ST | Owned by City - | RS-3 | 34 MORGAN PARK | Verified | 7/18/2006 - |
| 25-16-213-024-0000 | 10563 S WENTWORTH AVE | Owned by City - | RS-3 | 34 ROSELAND | Unverified - | - |
| 25-16-213-045-0000 | 10534 S LA SALLE ST | Owned by City - | RS-3 | 34 ROSELAND | Unverified - | - |
| 25-21-403-021-0000 | 11541 S YALE AVE | Owned by City - | RS-3 | 34 WEST PULLMAN | Unverified - | _ |
| 25-16-215-029-0000 | 10500 S LAFAYETTE AVE | Owned by City - | RS-3 | 34 ROSELAND | Unverified - | - |
| | | | | | | - |
| 25-16-404-028-0000 | 10728 S PERRY AVE | Owned by City - | RS-3 | 34 ROSELAND | Unverified - | - |
| 25-20-102-040-0000 | 1428 W 112TH ST | Owned by City - | RS-2 | 34 MORGAN PARK | Unverified - | - |
| 25-21-200-017-0000 | 334 W 111TH PL | Owned by City - | RS-3 | 34 ROSELAND | Unverified - | - |
| 25-21-200-023-0000 | 314 W 111TH PL | Owned by City - | RS-3 | 34 ROSELAND | Unverified - | = |
| 25-20-113-021-0000 | 11307 S LAFLIN ST | Owned by City - | RS-2 | 34 MORGAN PARK | Unverified - | - |
| 25-16-419-029-0000 | 304 W 110TH ST | Owned by City - | RS-3 | 34 ROSELAND | Unverified - | _ |
| 25-16-420-017-0000 | 217 W 109TH PL | Owned by City - | RS-3 | 34 ROSELAND | Unverified - | _ |
| | | | | | | - |
| 25-16-420-038-0000 | 218 W 110TH ST | Owned by City - | RS-3 | 34 ROSELAND | Unverified - | = |
| 25-16-420-039-0000 | 212 W 110TH ST | Owned by City - | RS-3 | 34 ROSELAND | Unverified - | - |
| 25-21-206-004-0000 | 137 W 111TH PL | Owned by City - | RS-3 | 34 ROSELAND | Unverified - | - |
| 25-16-202-008-0000 | 135 W 103RD ST | Owned by City - | RS-3 | 34 ROSELAND | Unverified - | - |
| 25-16-202-064-0000 | 36 W 103RD PL | Owned by City - | RS-3 | 34 ROSELAND | Unverified - | = |
| 25-16-426-031-0000 | 11002 S STATE ST | Owned by City - | RS-3 | 34 ROSELAND | Unverified - | _ |
| 25-16-426-040-0000 | 15 W 110TH ST | Owned by City - | RS-3 | 34 ROSELAND | Unverified - | - |
| 25-16-423-023-0000 | 338 W 110TH PL | Owned by City - | RS-3 | 34 ROSELAND | Unverified - | _ |
| 25-28-101-027-0000 | 11920 S UNION AVE | Owned by City - | RS-3 | 34 WEST PULLMAN | Unverified - | |
| | | | | | | 4/25/2002 - |
| 25-28-111-003-0000 | 615 W 120TH ST | Owned by City - | RT-4 | 34 WEST PULLMAN | Verified | ,,, |
| 25-19-414-035-0000 | 11848 S WATKINS AVE | Owned by City - | RS-2 | 34 MORGAN PARK | Verified | 1/30/2013 - |
| 25-21-106-006-0000 | 437 W 111TH ST | Owned by City - | C1-1 | 34 ROSELAND | Verified | 1/27/2004 - |
| 25-16-427-001-0000 | 356 W 111TH ST | Owned by City - | M1-1 | 34 ROSELAND | Unverified - | - |
| | | | DC 2 | | Varified | 3/3/2009 - |
| 25-16-426-045-0000 | 11011 S PERRY AVE | Owned by City - | RS-3 | 34 ROSELAND | Verified | |
| | | Owned by City - Owned by City - | RS-3 | | | |
| 25-16-422-037-0000 | 10948 S STATE ST | Owned by City - | RS-3 | 34 ROSELAND | Partially Verified | 7/14/2010 - |
| 25-16-422-037-0000 25-29-209-035-0000 | 10948 S STATE ST 854 W 122ND ST | Owned by City - Owned by City - | RS-3 PMD 10 | 34 ROSELAND 34 WEST PULLMAN | Partially Verified Unverified - | |
| 25-16-422-037-0000 25-29-209-035-0000 25-29-209-046-0000 | 10948 S STATE ST 854 W 122ND ST 12156 S GREEN ST | Owned by City - Owned by City - Owned by City - | RS-3 PMD 10 PMD 10 | 34 ROSELAND 34 WEST PULLMAN 34 WEST PULLMAN | Partially Verified Unverified - Unverified - | |
| 25-16-422-037-0000 25-29-209-035-0000 25-29-209-046-0000 25-29-209-007-0000 | 10948 S STATE ST 854 W 122ND ST 12156 S GREEN ST 12123 S PEORIA ST | Owned by City - Owned by City - Owned by City - Owned by City - | RS-3 PMD 10 PMD 10 PMD 10 | 34 ROSELAND 34 WEST PULLMAN 34 WEST PULLMAN 34 WEST PULLMAN | Partially Verified Unverified - Unverified - Unverified - | 7/14/2010 - - - - |
| 25-16-422-037-0000 25-29-209-035-0000 25-29-209-046-0000 25-29-209-007-0000 25-16-215-014-0000 | 10948 S STATE ST 854 W 122ND ST 12156 S GREEN ST 12123 S PEORIA ST 10545 S PERRY AVE | Owned by City - | RS-3 PMD 10 PMD 10 PMD 10 RS-3 | 34 ROSELAND 34 WEST PULLMAN 34 WEST PULLMAN 34 WEST PULLMAN 34 ROSELAND | Partially Verified Unverified - Unverified - Unverified - Verified | |
| 25-16-422-037-0000 25-29-209-035-0000 25-29-209-046-0000 25-29-209-007-0000 25-16-215-014-0000 25-28-102-017-0000 | 10948 S STATE ST 854 W 122ND ST 12156 S GREEN ST 12123 S PEORIA ST 1054S S PERRY AVE 11935 S UNION AVE | Owned by City - | RS-3 PMD 10 PMD 10 PMD 10 RS-3 RS-3 | 34 ROSELAND 34 WEST PULLMAN 34 WEST PULLMAN 34 WEST PULLMAN 34 ROSELAND 34 WEST PULLMAN | Partially Verified Unverified - Unverified - Unverified - Verified Unverified - | 7/14/2010 - - - - |
| 25-16-422-037-0000 25-29-209-035-0000 25-29-209-046-0000 25-29-209-007-0000 25-16-215-014-0000 | 10948 S STATE ST 854 W 122ND ST 12156 S GREEN ST 12123 S PEORIA ST 10545 S PERRY AVE | Owned by City - | RS-3 PMD 10 PMD 10 PMD 10 RS-3 | 34 ROSELAND 34 WEST PULLMAN 34 WEST PULLMAN 34 WEST PULLMAN 34 ROSELAND | Partially Verified Unverified - Unverified - Unverified - Verified | 7/14/2010 - - - - |
| 25-16-422-037-0000 25-29-209-035-0000 25-29-209-046-0000 25-29-209-007-0000 25-16-215-014-0000 25-28-102-017-0000 | 10948 S STATE ST 854 W 122ND ST 12156 S GREEN ST 12123 S PEORIA ST 1054S S PERRY AVE 11935 S UNION AVE | Owned by City - | RS-3 PMD 10 PMD 10 PMD 10 RS-3 RS-3 | 34 ROSELAND 34 WEST PULLMAN 34 WEST PULLMAN 34 WEST PULLMAN 34 ROSELAND 34 WEST PULLMAN | Partially Verified Unverified - Unverified - Unverified - Verified Unverified - | 7/14/2010 - - - - |
| 25-16-422-037-0000 25-29-209-035-0000 25-29-209-046-0000 25-29-209-007-0000 25-16-215-014-0000 25-28-102-017-0000 25-28-102-017-0000 | 10948 S STATE ST 854 W 122ND ST 12156 S GREEN ST 12123 S PEORIA ST 10545 S PERRY AVE 11935 S UNION AVE 12022 S LOWE AVE | Owned by City - | RS-3 PMD 10 PMD 10 PMD 10 RS-3 RS-3 RS-3 | 34 ROSELAND 34 WEST PULLMAN 34 WEST PULLMAN 34 WEST PULLMAN 34 ROSELAND 34 WEST PULLMAN 34 WEST PULLMAN | Partially Verified Unverified - Unverified - Unverified - Verified Unverified - Unverified - Unverified - | 7/14/2010 - - - - |
| 25-16-422-037-0000 25-29-209-035-0000 25-29-209-046-0000 25-29-209-007-0000 25-16-215-014-0000 25-28-102-017-0000 25-28-110-031-0000 25-29-202-016-0000 | 10948 S STATE ST 854 W 122ND ST 12156 S GREEN ST 12123 S PEORIA ST 10545 S PERRY AVE 11935 S UNION AVE 12022 S LOWE AVE 846 W 120TH ST | Owned by City - | RS-3 PMD 10 PMD 10 PMD 10 RS-3 RS-3 RS-3 PMD 10 PMD 10 | 34 ROSELAND 34 WEST PULLMAN 34 WEST PULLMAN 34 WEST PULLMAN 36 ROSELAND 34 WEST PULLMAN 34 WEST PULLMAN 34 WEST PULLMAN | Partially Verified Unverified - Unverified - Unverified - Verified Unverified - Unverified - Unverified - Unverified - | 7/14/2010 - - - - |
| 25-16-422-037-0000 25-29-209-035-0000 25-29-209-046-0000 25-29-209-007-0000 25-16-215-014-0000 25-28-102-017-0000 25-28-10-031-0000 25-29-210-008-0000 | 10948 S STATE ST 854 W 122ND ST 12156 S GREEN ST 12125 S PEORIA ST 12123 S PEORIA ST 10545 S PERRY AVE 11935 S UNION AVE 12022 S LOWE AVE 846 W 120TH ST 12121 S GREEN ST | Owned by City - | RS-3 PMD 10 PMD 10 PMD 10 RS-3 RS-3 RS-3 | 34 ROSELAND 34 WEST PULLMAN 34 WEST PULLMAN 34 WEST PULLMAN 34 ROSELAND 34 WEST PULLMAN | Partially Verified Unverified - Unverified - Unverified - Verified Unverified - Unverified - Unverified - Unverified - Unverified - Unverified - | 7/14/2010 |
| 25-16-422-037-0000 25-29-209-035-0000 25-29-209-046-0000 25-29-209-007-0000 25-16-215-014-0000 25-28-110-031-0000 25-29-202-016-0000 25-29-210-005-0000 25-19-210-005-0000 25-19-210-005-0000 | 10948 S STATE ST 854 W 122ND ST 12156 S GREEN ST 12123 S PEORIA ST 10545 S PERRY AVE 11935 S UNION AVE 12022 S LOWE AVE 846 W 120TH ST 12121 S GREEN ST 10730 S PERRY AVE 11312 S HOMEWOOD AVE | Owned by City - | RS-3 PMD 10 PMD 10 PMD 10 RS-3 RS-3 RS-3 PMD 10 PMD 10 RS-3 RS-3 | 34 ROSELAND 34 WEST PULLMAN 34 WEST PULLMAN 34 WEST PULLMAN 34 ROSELAND 34 WEST PULLMAN 34 ROSELAND 34 MORGAN PARK | Partially Verified Unverified - Unverified - Unverified - Verified - Unverified - Unverified - Unverified - Unverified - Unverified - Verified Verified | 7/14/2010 |
| 25-16-422-037-0000 25-29-209-035-0000 25-29-209-046-0000 25-29-209-007-0000 25-16-215-014-0000 25-28-102-017-0000 25-28-110-031-0000 25-29-210-008-0000 25-19-210-008-0000 25-19-210-008-0000 25-19-210-008-0000 25-28-101-028-0000 25-28-101-028-0000 | 10948 S STATE ST 854 W 122ND ST 12156 S GREEN ST 12123 S PEORIA ST 12123 S PEORIA ST 10545 S PERRY AVE 11935 S UNION AVE 12022 S LOWE AVE 846 W 120TH ST 12121 S GREEN ST 10730 S PERRY AVE 11312 S HOMEWOOD AVE 11924 S UNION AVE | Owned by City - | RS-3 PMD 10 PMD 10 PMD 10 RS-3 RS-3 RS-3 PMD 10 PMD 10 RS-3 RS-3 RS-3 | 34 ROSELAND 34 WEST PULLMAN 34 WEST PULLMAN 34 WEST PULLMAN 34 ROSELAND 34 WEST PULLMAN 34 MOSELAND 34 MOSELAND 34 MORGAN PARK 34 WEST PULLMAN | Partially Verified Unverified - Unverified - Unverified - Verified Unverified - Unverified - Unverified - Unverified - Verified Verified Unverified - Verified Unverified - Verified Unverified | 7/14/2010 |
| 25-16-422-037-0000 25-29-209-035-0000 25-29-209-046-0000 25-29-209-007-0000 25-16-215-014-0000 25-28-102-017-0000 25-28-110-031-0000 25-29-202-016-0000 25-29-210-008-0000 25-16-404-029-0000 25-19-222-006-00000 25-28-110-028-0000 25-28-110-028-0000 25-28-110-1028-0000 | 10948 S STATE ST 854 W 122ND ST 12156 S GREEN ST 12123 S PEORIA ST 10545 S PERRY AVE 11935 S UNION AVE 12022 S LOWE AVE 846 W 120TH ST 12121 S GREEN ST 10730 S PERRY AVE 11312 S HOMEWOOD AVE 11324 S UNION AVE 755 W 118TH ST | Owned by City - | RS-3 PMD 10 PMD 10 RS-3 RS-3 PMD 10 PMD 10 RS-3 RS-3 RS-3 RS-3 C1-1 | 34 ROSELAND 34 WEST PULLMAN 34 WEST PULLMAN 34 WEST PULLMAN 36 ROSELAND 36 WEST PULLMAN 36 ROSELAND 36 MORGAN PARK 36 WEST PULLMAN 37 WEST PULLMAN 38 WEST PULLMAN | Partially Verified Unverified - Unverified - Unverified - Verified - Unverified - Unverified - Unverified - Unverified - Verified - Unverified - Verified Verified Unverified - Unverified - Unverified - Unverified - Unverified - Unverified - | 7/14/2010 |
| 25-16-422-037-0000 25-29-209-035-0000 25-29-209-046-0000 25-29-209-007-0000 25-16-215-014-0000 25-28-110-031-0000 25-28-110-031-0000 25-29-202-016-0000 25-29-202-016-0000 25-19-222-006-0000 25-19-222-006-0000 25-28-101-028-0000 25-21-2002-00000 25-21-2002-00000 25-21-2002-00000000000000000000000000000 | 10948 S STATE ST 854 W 122ND ST 12126 S GREEN ST 12123 S PEORIA ST 10545 S PERRY AVE 11935 S UNION AVE 12022 S LOWE AVE 846 W 120TH ST 12121 S GREEN ST 10730 S PERRY AVE 11312 S HOMEWOOD AVE 11924 S UNION AVE 755 W 118TH ST 344 W 116TH ST | Owned by City - | RS-3 PMD 10 PMD 10 PMD 10 RS-3 RS-3 PMD 10 PMD 10 PMD 10 RS-3 RS-3 RS-3 RS-3 RS-3 | 34 ROSELAND 34 WEST PULLMAN 34 MORGAN PARK 34 WEST PULLMAN 34 WEST PULLMAN 34 WEST PULLMAN 34 WEST PULLMAN | Partially Verified Unverified - Unverified - Unverified - Verified - Unverified - Unverified - Unverified - Verified - Verified Verified - Verified Verified Unverified - | 7/14/2010 |
| 25-16-422-037-0000 25-29-209-035-0000 25-29-209-046-0000 25-29-209-007-0000 25-16-215-014-0000 25-28-102-017-0000 25-28-110-031-0000 25-29-210-008-0000 25-19-210-008-0000 25-19-210-008-0000 25-28-101-028-0000 25-28-101-028-0000 25-28-101-028-0000 25-28-101-028-0000 25-21-327-002-0000 25-21-327-002-0000 25-21-327-002-0000 | 10948 S STATE ST 854 W 122ND ST 12156 S GREEN ST 12125 S PEORIA ST 10545 S PERRY AVE 11935 S UNION AVE 12022 S LOWE AVE 846 W 120TH ST 12121 S GREEN ST 10730 S PERRY AVE 11312 S HOMEWOOD AVE 11924 S UNION AVE 755 W 118TH ST 344 W 116TH ST 10565 S WENTWORTH AVE | Owned by City - | RS-3 PMD 10 PMD 10 RS-3 RS-3 PMD 10 PMD 10 PS-3 RS-3 RS-3 RS-3 RS-3 RS-3 RS-3 | 34 ROSELAND 34 WEST PULLMAN 34 WEST PULLMAN 34 WEST PULLMAN 34 ROSELAND 34 WEST PULLMAN 34 MOSELAND 34 MORGAN PARK 34 WEST PULLMAN | Partially Verified Unverified - Verified - Verified Unverified - | 7/14/2010 |
| 25-16-422-037-0000 25-29-209-035-0000 25-29-209-046-0000 25-29-209-007-0000 25-16-215-014-0000 25-28-102-017-0000 25-28-110-031-0000 25-29-210-008-0000 25-16-404-029-0000 25-19-212-008-0000 25-21-21-028-0000 25-21-21-008-0000 25-21-327-002-0000 25-21-327-002-0000 25-21-327-002-0000 25-21-327-002-0000 25-21-327-002-0000 25-21-327-002-0000 25-21-327-002-0000 | 10948 S STATE ST 854 W 122ND ST 12156 S GREEN ST 12123 S PEORIA ST 10545 S PERRY AVE 11935 S UNION AVE 12022 S LOWE AVE 846 W 120TH ST 12121 S GREEN ST 10730 S PERRY AVE 11312 S HOMEWOOD AVE 11924 S UNION AVE 755 W 118TH ST 344 W 116TH ST 10565 S WENTWORTH AVE 11804 S PEORIA ST | Owned by City - | RS-3 PMD 10 PMD 10 PMD 10 RS-3 RS-3 RS-3 PMD 10 PMD 10 RS-3 RS-3 RS-3 RS-3 RS-3 RS-3 | 34 ROSELAND 34 WEST PULLMAN 34 WEST PULLMAN 34 WEST PULLMAN 36 ROSELAND 36 WEST PULLMAN 37 WEST PULLMAN 37 WEST PULLMAN 38 ROSELAND 38 WEST PULLMAN 39 WEST PULLMAN 30 WEST PULLMAN 30 WEST PULLMAN 31 WEST PULLMAN | Partially Verified Unverified - Verified Verified Unverified - | 7/14/2010 |
| 25-16-422-037-0000 25-29-209-045-0000 25-29-209-046-0000 25-29-209-007-0000 25-16-215-014-0000 25-28-102-017-0000 25-28-110-031-0000 25-29-202-016-0000 25-29-202-016-0000 25-19-202-006-0000 25-19-202-006-0000 25-21-302-006-0000 25-21-302-006-0000 25-21-302-006000 25-21-302-0060000 25-21-302-0060000 25-21-302-006000000 25-21-302-00600000000000000000000000000000000 | 10948 S STATE ST 854 W 122ND ST 12156 S GREEN ST 12123 S PEORIA ST 10545 S PERRY AVE 11935 S UNION AVE 12022 S LOWE AVE 846 W 120TH ST 12121 S GREEN ST 10730 S PERRY AVE 11312 S HOMEWOOD AVE 11924 S UNION AVE 755 W 118TH ST 344 W 116TH ST 10565 S WENTWOOTTH AVE 11804 S PEORIA ST 808 W 119TH ST | Owned by City - | RS-3 PMD 10 PMD 10 PMD 10 RS-3 RS-3 RS-3 PMD 10 PMD 10 PMD 10 PM5-3 RS-3 RS-3 C1-1 RS-3 RS-3 | 34 ROSELAND 34 WEST PULLMAN 34 MORGAN PARK 34 WEST PULLMAN | Partially Verified Unverified - Unverified - Unverified - Verified - Unverified - | 7/14/2010 |
| 25-16-422-037-0000 25-29-209-035-0000 25-29-209-046-0000 25-29-209-007-0000 25-16-215-014-0000 25-28-102-017-0000 25-28-110-031-0000 25-29-210-008-0000 25-16-404-029-0000 25-18-110-028-0000 25-28-110-028-0000 25-28-110-1028-0000 25-21-327-002-0000 25-21-327-002-0000 25-21-327-002-0000 25-21-327-002-0000 25-20-421-017-0000 25-20-421-031-0020 25-20-421-031-0000 25-20-421-031-0000 25-20-421-031-0000 | 10948 S STATE ST 854 W 122ND ST 12156 S GREEN ST 12125 S PEORIA ST 10545 S PERRY AVE 11935 S UNION AVE 12022 S LOWE AVE 846 W 120TH ST 12121 S GREEN ST 10730 S PERRY AVE 11312 S HOMEWOOD AVE 11924 S UNION AVE 755 W 118TH ST 144 W 116TH ST 10565 S WENTWORTH AVE 11804 S PEORIA ST 1080 W 119TH ST 10229 S UNION AVE | Owned by City - | RS-3 PMD 10 PMD 10 PMD 10 RS-3 RS-3 RS-3 PMD 10 PMD 10 RS-3 RS-3 C1-1 RS-3 RS-3 C1-1 RS-3 | 34 ROSELAND 34 WEST PULLMAN 34 WEST PULLMAN 34 WEST PULLMAN 34 ROSELAND 34 WEST PULLMAN 34 MOSELAND 34 MEST PULLMAN 34 WEST PULLMAN 34 ROSELAND 34 WEST PULLMAN | Partially Verified Unverified - Verified Verified Unverified - | 7/14/2010 |
| 25-16-422-037-0000 25-29-209-045-0000 25-29-209-046-0000 25-29-209-007-0000 25-16-215-014-0000 25-28-102-017-0000 25-28-110-031-0000 25-29-202-016-0000 25-29-202-016-0000 25-19-202-006-0000 25-19-202-006-0000 25-21-302-006-0000 25-21-302-006-0000 25-21-302-006000 25-21-302-0060000 25-21-302-0060000 25-21-302-006000000 25-21-302-00600000000000000000000000000000000 | 10948 S STATE ST 854 W 122ND ST 12156 S GREEN ST 12123 S PEORIA ST 10545 S PERRY AVE 11935 S UNION AVE 12022 S LOWE AVE 846 W 120TH ST 12121 S GREEN ST 10730 S PERRY AVE 11312 S HOMEWOOD AVE 11924 S UNION AVE 755 W 118TH ST 344 W 116TH ST 10565 S WENTWOOTTH AVE 11804 S PEORIA ST 808 W 119TH ST | Owned by City - | RS-3 PMD 10 PMD 10 PMD 10 RS-3 RS-3 RS-3 PMD 10 PMD 10 PMD 10 PM5-3 RS-3 RS-3 C1-1 RS-3 RS-3 | 34 ROSELAND 34 WEST PULLMAN 34 MORGAN PARK 34 WEST PULLMAN | Partially Verified Unverified - Unverified - Unverified - Verified - Unverified - | 7/14/2010 |
| 25-16-422-037-0000 25-29-209-035-0000 25-29-209-046-0000 25-29-209-007-0000 25-16-215-014-0000 25-28-102-017-0000 25-28-110-031-0000 25-29-210-008-0000 25-16-404-029-0000 25-18-110-028-0000 25-28-110-028-0000 25-28-110-1028-0000 25-21-327-002-0000 25-21-327-002-0000 25-21-327-002-0000 25-21-327-002-0000 25-20-421-017-0000 25-20-421-031-0020 25-20-421-031-0000 25-20-421-031-0000 25-20-421-031-0000 | 10948 S STATE ST 854 W 122ND ST 12156 S GREEN ST 12125 S PEORIA ST 10545 S PERRY AVE 11935 S UNION AVE 12022 S LOWE AVE 846 W 120TH ST 12121 S GREEN ST 10730 S PERRY AVE 11312 S HOMEWOOD AVE 11924 S UNION AVE 755 W 118TH ST 144 W 116TH ST 10565 S WENTWORTH AVE 11804 S PEORIA ST 1080 W 119TH ST 10229 S UNION AVE | Owned by City - | RS-3 PMD 10 PMD 10 PMD 10 RS-3 RS-3 RS-3 PMD 10 PMD 10 RS-3 RS-3 C1-1 RS-3 RS-3 C1-1 RS-3 | 34 ROSELAND 34 WEST PULLMAN 34 WEST PULLMAN 34 WEST PULLMAN 34 ROSELAND 34 WEST PULLMAN 34 MOSELAND 34 MEST PULLMAN 34 WEST PULLMAN 34 ROSELAND 34 WEST PULLMAN | Partially Verified Unverified - Verified Verified Unverified - | 7/14/2010 |
| 25-16-422-037-0000 25-29-209-035-0000 25-29-209-046-0000 25-29-209-007-0000 25-16-215-014-0000 25-28-102-017-0000 25-28-110-031-0000 25-29-210-008-0000 25-16-404-029-0000 25-19-222-006-00000 25-21-327-002-0000 25-21-327-002-0000 25-21-327-002-0000 25-21-327-002-0000 25-21-327-002-0000 25-21-327-002-0000 25-21-327-002-0000 25-21-327-002-0000 25-21-327-002-0000 25-20-328-008-0000 25-20-328-008-0000 25-20-328-008-0000 25-16-217-074-0000 | 10948 S STATE ST 854 W 122ND ST 12156 S GREEN ST 12123 S PEORIA ST 10545 S PERRY AVE 11935 S UNION AVE 12022 S LOWE AVE 846 W 120TH ST 12121 S GREEN ST 10730 S PERRY AVE 11312 S HOMEWOOD AVE 11312 S HOMEWOOD AVE 11924 S UNION AVE 755 W 118TH ST 344 W 116TH ST 10565 S WENTWORTH AVE 11804 S PEORIA ST 808 W 119TH ST 10229 S UNION AVE 216 W 107TH ST | Owned by City - | RS-3 PMD 10 PMD 10 PMD 10 RS-3 RS-3 RS-3 PMD 10 PMD 10 RS-3 RS-3 C1-1 RS-3 RS-3 C1-1 RS-3 RS-3 RS-3 | 34 ROSELAND 34 WEST PULLMAN 34 WEST PULLMAN 34 WEST PULLMAN 36 ROSELAND 37 WEST PULLMAN 36 WEST PULLMAN 37 WEST PULLMAN 38 ROSELAND 38 ROSELAND 39 WEST PULLMAN 30 WEST PULLMAN 30 WEST PULLMAN 31 WEST PULLMAN 32 WEST PULLMAN 33 WEST PULLMAN 34 WEST PULLMAN 34 WEST PULLMAN 35 WEST PULLMAN 36 WEST PULLMAN 37 WEST PULLMAN 38 WEST PULLMAN 39 WEST PULLMAN 30 WEST PULLMAN 30 WEST PULLMAN 31 WEST PULLMAN 32 WEST PULLMAN 33 WEST PULLMAN 34 WEST PULLMAN 34 WEST PULLMAN 35 WEST PULLMAN 36 WEST PULLMAN 37 WEST PULLMAN 38 WEST PULLMAN 39 WEST PULLMAN 30 WEST PULLMAN 30 WEST PULLMAN 31 WEST PULLMAN 32 WEST PULLMAN 33 WEST PULLMAN 34 WEST PULLMAN | Partially Verified Unverified - | 7/14/2010 |
| 25-16-422-037-0000 25-29-209-035-0000 25-29-209-046-0000 25-29-209-007-0000 25-16-215-014-0000 25-28-102-017-0000 25-28-110-031-0000 25-29-210-008-0000 25-16-404-029-0000 25-19-222-006-0000 25-21-327-002-0000 25-21-327-002-0000 25-21-327-002-0000 25-21-327-002-0000 25-21-327-002-0000 25-21-327-002-0000 25-16-213-023-0000 25-20-421-017-0000 25-16-213-023-0000 25-16-217-074-0000 25-16-217-074-0000 25-16-306-026-0000 25-16-306-026-00000 25-21-411-029-0000 | 10948 S STATE ST 854 W 122ND ST 12125 S GREEN ST 12123 S PEORIA ST 12123 S PEORIA ST 10545 S PERRY AVE 11935 S UNION AVE 12022 S LOWE AVE 846 W 120TH ST 12121 S GREEN ST 10730 S PERRY AVE 11924 S UNION AVE 11924 S UNION AVE 755 W 118TH ST 344 W 116TH ST 10565 S WENTWORTH AVE 11804 S PEORIA ST 10239 S UNION AVE 216 W 197TH ST 10224 S EGGLESTON AVE | Owned by City - | RS-3 PMD 10 PMD 10 PMD 10 RS-3 RS-3 RS-3 PMD 10 RS-3 RS-3 C1-1 RS-3 RS-3 C1-1 RS-3 RS-3 C5-1 RS-2 RS-2 RS-2 RS-2 RS-2 | 34 ROSELAND 34 WEST PULLMAN 34 WEST PULLMAN 34 WEST PULLMAN 34 ROSELAND 36 WEST PULLMAN 37 WEST PULLMAN 38 WEST PULLMAN 39 WEST PULLMAN 30 WEST PULLMAN 30 WEST PULLMAN 31 WEST PULLMAN 32 WEST PULLMAN 33 WEST PULLMAN 34 WEST PULLMAN 34 WEST PULLMAN 35 WEST PULLMAN 36 WEST PULLMAN 37 WEST PULLMAN 38 WEST PULLMAN 39 WEST PULLMAN 30 WEST PULLMAN 30 WEST PULLMAN 31 WEST PULLMAN 32 WEST PULLMAN 33 WEST PULLMAN 34 WEST PULLMAN 35 WEST PULLMAN 36 WEST PULLMAN 37 WEST PULLMAN 38 WEST PULLMAN 38 WEST PULLMAN 39 WEST PULLMAN 30 WEST PULLMAN 30 WEST PULLMAN 31 WEST PULLMAN 32 WEST PULLMAN 33 WEST PULLMAN 34 WEST PULLMAN 35 WEST PULLMAN 36 WEST PULLMAN 37 WEST PULLMAN 37 WEST PULLMAN 38 WEST PULLMAN 39 WEST PULLMAN 30 WEST PULLMAN 30 WEST PULLMAN 30 WEST PULLMAN 30 WEST PULLMAN 31 WEST PULLMAN 32 WEST PULLMAN 33 WEST PULLMAN 34 WEST PULLMAN 35 WEST PULLMAN 36 WEST PULLMAN 37 WEST PULLMAN 37 WEST PULLMAN 38 WEST PULLMAN 38 WEST PULLMAN 39 WEST PULLMAN 30 WEST PULLMAN | Partially Verified Unverified - Verified - Verified - Unverified - | 7/14/2010 |
| 25-16-422-037-0000 25-29-209-045-0000 25-29-209-046-0000 25-29-209-007-0000 25-16-215-014-0000 25-28-102-017-0000 25-28-110-031-0000 25-29-210-008-0000 25-16-404-029-0000 25-19-212-008-0000 25-21-327-002-0000 25-21-327-002-0000 25-21-327-002-0000 25-21-327-002-0000 25-21-327-002-0000 25-21-327-002-0000 25-21-36-21-302-30000 25-16-213-07-00000 25-16-213-07-00000 25-16-213-07-0000000000000000000000000000000000 | 10948 S STATE ST 854 W 122ND ST 12126 S GREEN ST 12123 S PEORIA ST 10545 S PERRY AVE 11935 S UNION AVE 12022 S LOWE AVE 846 W 120TH ST 12121 S GREEN ST 10730 S PERRY AVE 11312 S HOMEWOOD AVE 11312 S HOMEWOOD AVE 11924 S UNION AVE 755 W 118TH ST 344 W 116TH ST 10565 S WENTHOWTH AVE 11804 S PEORIA ST 808 W 119TH ST 10229 S UNION AVE 216 W 107TH ST 10724 S EGGLESTON AVE 11626 S VENTHOWTH AVE | Owned by City | RS-3 PMD 10 PMD 10 PMD 10 RS-3 RS-3 RS-3 PMD 10 PMD 10 RS-3 RS-3 C1-1 | 34 ROSELAND 34 WEST PULLMAN 34 WEST PULLMAN 34 WEST PULLMAN 36 ROSELAND 36 WEST PULLMAN 37 WEST PULLMAN 37 WEST PULLMAN 38 WEST PULLMAN 39 WEST PULLMAN 30 WEST PULLMAN 30 WEST PULLMAN 31 WEST PULLMAN | Partially Verified Unverified - | 7/14/2010 |
| 25-16-422-037-0000 25-29-209-035-0000 25-29-209-046-0000 25-29-209-007-0000 25-16-215-014-0000 25-28-102-017-0000 25-28-110-031-0000 25-29-209-016-0000 25-29-209-0000 25-16-404-029-0000 25-18-10-028-0000 25-21-327-002-0000 25-21-327-002-0000 25-21-410-035-0000 25-16-213-023-0000 25-16-213-023-0000 25-16-213-023-0000 25-16-213-023-0000 25-16-213-023-0000 25-16-213-023-0000 25-16-213-023-0000 25-16-213-023-0000 25-16-213-023-0000 25-16-213-023-0000 25-16-213-023-0000 25-16-213-023-0000 25-16-213-023-0000 25-16-214-11-029-0000 25-21-411-029-0000 25-21-426-038-0000 25-21-426-038-0000 | 10948 S STATE ST 854 W 122ND ST 12125 S GREEN ST 12123 S PEORIA ST 12123 S PEORIA ST 12123 S PEORIA ST 10545 S PERRY AVE 11935 S UNION AVE 12022 S LOWE AVE 846 W 120TH ST 12121 S GREEN ST 10730 S PERRY AVE 11932 S HOMEWOOD AVE 11924 S UNION AVE 755 W 118TH ST 344 W 116TH ST 10565 S WENTWORTH AVE 11804 S PEORIA ST 10229 S UNION AVE 216 W 107TH ST 10724 S EGGLESTON AVE 11626 S WENTWORTH AVE 1152 W 119TH ST 11818 S PERRY AVE | Owned by City - | RS-3 PMD 10 PMD 10 PMD 10 RS-3 RS-3 RS-3 PMD 10 PMD 10 RS-3 RS-3 C1-1 RS-3 RS-3 C1-1 RS-2 RS-2 RS-2 RS-2 RS-3 B1-1 RS-3 | 34 ROSELAND 34 WEST PULLMAN 34 WEST PULLMAN 34 WEST PULLMAN 34 ROSELAND 34 WEST PULLMAN | Partially Verified Unverified - | 7/14/2010 |
| 25-16-422-037-0000 25-29-209-035-0000 25-29-209-046-0000 25-29-209-007-0000 25-16-215-014-0000 25-28-102-017-0000 25-28-110-031-0000 25-29-210-008-0000 25-19-222-006-0000 25-19-222-006-0000 25-21-327-002-0000 25-21-327-002-0000 25-21-327-002-0000 25-21-327-002-0000 25-21-327-002-0000 25-21-327-002-0000 25-21-327-002-0000 25-21-327-002-0000 25-21-327-002-0000 25-21-327-002-0000 25-21-327-002-0000 25-21-327-002-0000 25-21-327-002-0000 25-21-327-002-0000 25-21-327-002-0000 25-21-427-012-0000 25-21-427-012-0000 25-21-427-012-00000 25-21-427-012-00000 25-21-427-012-00000 | 10948 S STATE ST 854 W 122ND ST 12125 S GREEN ST 12125 S PEORIA ST 10545 S PERRY AVE 11935 S UNION AVE 12022 S LOWE AVE 846 W 120TH ST 12121 S GREEN ST 10730 S PERRY AVE 11312 S HOMEWOOD AVE 11924 S UNION AVE 755 W 118TH ST 344 W 116TH ST 10565 S WENTWORTH AVE 11804 S PEORIA ST 808 W 119TH ST 10724 S EGGLESTON AVE 11626 S WENTWORTH AVE 11626 S WENTWORTH AVE 11626 S WENTWORTH AVE 11626 S WENTWORTH AVE 11528 S UNION AVE 11626 S WENTWORTH AVE 11528 S UNION AVE 11626 S WENTWORTH AVE 11528 S UNION AVE 11626 S WENTWORTH AVE 1528 W 119TH ST 11818 S PERRY AVE 244 W 111TH PL | Owned by City - | RS-3 PMD 10 PMD 10 PMD 10 RS-3 RS-3 RS-3 PMD 10 RS-3 RS-3 C1-1 RS-3 RS-3 C1-1 RS-2 RS-2 RS-2 RS-2 RS-2 RS-2 RS-2 RS-3 B1-1 RS-3 RS-3 RS-3 | 34 ROSELAND 34 WEST PULLMAN 34 WEST PULLMAN 34 WEST PULLMAN 34 ROSELAND 34 WEST PULLMAN | Partially Verified Unverified - Verified - Verified - Unverified - | 7/14/2010 |
| 25-16-422-037-0000 25-29-209-045-0000 25-29-209-046-0000 25-29-209-007-0000 25-16-215-014-0000 25-28-102-017-0000 25-28-110-031-0000 25-29-210-008-0000 25-16-404-029-0000 25-19-212-008-0000 25-21-327-002-0000 25-21-327-002-0000 25-21-327-002-0000 25-21-327-002-0000 25-21-327-002-0000 25-21-327-002-0000 25-21-327-002-0000 25-21-327-002-0000 25-21-327-002-0000 25-21-400-035-00000 25-16-213-07-00000 25-21-4101-00000 25-21-41029-00000 25-21-41029-00000 25-21-41029-00000 25-21-41029-00000 25-21-41029-00000 25-21-41020-00000 25-21-41020-00000 25-21-41020-00000 25-21-41020-000000 25-21-41020-000000 25-21-41020-000000000000000000000000000000 | 10948 S STATE ST 854 W 122ND ST 12126 S GREEN ST 12123 S PEORIA ST 10545 S PERRY AVE 11935 S UNION AVE 12022 S LOWE AVE 846 W 120TH ST 12121 S GREEN ST 10730 S PERRY AVE 11312 S HOMEWOOD AVE 11312 S HOMEWOOD AVE 11312 S HOMEWOOD AVE 11324 S UNION AVE 755 W 118TH ST 344 W 116TH ST 10565 S WENTWORTH AVE 11804 S PEORIA ST 808 W 119TH ST 10229 S UNION AVE 216 W 107TH ST 10724 S EGGLESTON AVE 11526 S WENTWORTH AVE 152 W 119TH ST 11818 S PERRY AVE 244 W 111TH PL 10856 S WENTWORTH AVE | Owned by City | RS-3 PMD 10 PMD 10 PMD 10 RS-3 RS-3 RS-3 PMD 10 RS-3 RS-3 PMD 10 RS-3 RS-3 C1-1 RS-2 RS-2 RS-2 RS-2 RS-2 RS-3 RS-3 RS-3 RS-3 RS-3 RS-3 RS-3 RS-3 | 34 ROSELAND 34 WEST PULLMAN 34 WEST PULLMAN 34 WEST PULLMAN 36 ROSELAND 36 ROSELAND 37 WEST PULLMAN 36 WEST PULLMAN 37 WEST PULLMAN 37 WEST PULLMAN 38 WEST PULLMAN 39 WEST PULLMAN 30 WEST PULLMAN 30 WEST PULLMAN 31 WEST PULLMAN 31 WEST PULLMAN 32 WEST PULLMAN 33 WEST PULLMAN 34 WEST PULLMAN 34 WEST PULLMAN 36 WEST PULLMAN 37 WEST PULLMAN 37 WEST PULLMAN 38 WEST PULLMAN 39 ROSELAND 31 ROSELAND | Partially Verified Unverified - | 7/14/2010 |
| 25-16-422-037-0000 25-29-209-035-0000 25-29-209-046-0000 25-29-209-007-0000 25-16-215-014-0000 25-28-102-017-0000 25-28-110-031-0000 25-29-210-008-0000 25-19-222-006-0000 25-19-222-006-0000 25-28-101-028-0000 25-28-101-028-0000 25-21-327-002-0000 25-21-327-002-0000 25-21-410-20-0000 25-21-411-029-0000 25-21-411-029-0000 25-21-411-029-0000 25-21-411-029-0000 25-21-421-038-0000 25-21-421-038-0000 25-21-421-038-0000 25-21-421-038-0000 25-21-421-038-0000 25-21-421-038-0000 25-21-421-038-0000 25-21-421-038-0000 25-21-421-038-0000 25-21-421-038-0000 25-21-421-040-0000 25-21-641-040-0000 25-16-414-040-0000 25-16-414-040-0000 | 10948 S STATE ST 854 W 122ND ST 12126 S GREEN ST 12123 S PEORIA ST 10545 S PERRY AVE 11935 S UNION AVE 12022 S LOWE AVE 846 W 120TH ST 12121 S GREEN ST 10730 S PERRY AVE 11924 S UNION AVE 11924 S UNION AVE 755 W 118TH ST 344 W 116TH ST 10565 S WENTWORTH AVE 11804 S PEORIA ST 10229 S UNION AVE 216 W 107TH ST 10724 S EGGLESTON AVE 11526 S WENTWORTH AVE 11528 S PERRY AVE 244 W 111TH PL 10856 S WENTWORTH AVE | Owned by City - | RS-3 PMD 10 PMD 10 PMD 10 RS-3 RS-3 RS-3 PMD 10 RS-3 RS-3 RS-3 C1-1 RS-3 RS-3 C1-1 RS-2 RS-2 RS-2 RS-2 RS-3 B1-1 RS-3 RS-3 RS-3 RS-3 RS-3 RS-3 RS-3 RS-3 | 34 ROSELAND 34 WEST PULLMAN 34 WEST PULLMAN 34 WEST PULLMAN 34 ROSELAND 34 WEST PULLMAN 34 MOSELAND 36 MOSELAND 37 WEST PULLMAN 38 WEST PULLMAN 39 WEST PULLMAN 30 WEST PULLMAN 30 WEST PULLMAN 31 WEST PULLMAN 32 WEST PULLMAN 34 WEST PULLMAN 36 WEST PULLMAN 37 WEST PULLMAN 38 WEST PULLMAN 39 WEST PULLMAN 30 WEST PULLMAN 30 WEST PULLMAN 31 WEST PULLMAN 32 WEST PULLMAN 33 WEST PULLMAN 34 ROSELAND 34 ROSELAND 34 ROSELAND | Partially Verified Unverified - Verified - Unverified - | 7/14/2010 |
| 25-16-422-037-0000 25-29-209-035-0000 25-29-209-046-0000 25-29-209-047-0000 25-16-215-014-0000 25-28-102-017-0000 25-28-110-031-0000 25-29-210-008-0000 25-16-404-029-0000 25-19-222-006-0000 25-21-327-002-0000 25-21-327-002-0000 25-21-327-002-0000 25-21-327-002-0000 25-21-327-002-0000 25-21-327-002-0000 25-16-213-023-0000 25-16-213-023-0000 25-16-211-023-0000 25-16-217-074-0000 25-16-217-074-0000 25-21-426-038-0000 25-21-427-019-0000 25-21-427-019-0000 25-21-427-019-0000 25-21-427-019-0000 25-21-427-019-0000 25-21-427-019-0000 25-21-427-019-0000 25-21-427-019-0000 25-21-427-019-0000 25-21-427-019-0000 25-21-410-023-0000 25-16-412-040-00000 25-16-412-040-00000 25-16-414-042-00000 25-16-414-041-00000 | 10948 S STATE ST 854 W 122ND ST 12126 S GREEN ST 12123 S PEORIA ST 10545 S PERRY AVE 11935 S UNION AVE 12022 S LOWE AVE 846 W 120TH ST 12121 S GREEN ST 10730 S PERRY AVE 11312 S HOMEWOOD AVE 11924 S UNION AVE 755 W 118TH ST 344 W 116TH ST 10565 S WENTWORTH AVE 11804 S PEORIA ST 808 W 119TH ST 10724 S EGGLESTON AVE 11626 S WENTWORTH AVE 11526 S WENTWORTH AVE 11526 S WENTWORTH AVE 11526 S WENTWORTH AVE 152 W 119TH ST 11818 S PERRY AVE 244 W 111TH PL 10856 S WENTWORTH AVE 20 W 109TH ST 10856 S WENTWORTH AVE 20 W 109TH ST | Owned by City - | RS-3 PMD 10 PMD 10 PMD 10 RS-3 RS-3 RS-3 PMD 10 RS-3 RS-3 C1-1 RS-3 RS-3 C1-1 RS-2 RS-2 RS-2 RS-2 RS-2 RS-2 RS-2 RS-3 B1-1 RS-3 RS-3 RS-3 RS-3 RS-3 RS-3 RS-3 RS-3 | 34 ROSELAND 34 WEST PULLMAN 34 WEST PULLMAN 34 WEST PULLMAN 34 ROSELAND 34 WEST PULLMAN 34 MOSELAND 34 MOSELAND 34 WEST PULLMAN 36 WEST PULLMAN 37 WEST PULLMAN 38 WEST PULLMAN 39 WEST PULLMAN 30 WEST PULLMAN 31 WEST PULLMAN 34 WEST PULLMAN 36 ROSELAND 36 ROSELAND 37 ROSELAND 37 ROSELAND 38 ROSELAND 38 ROSELAND 38 ROSELAND | Partially Verified Unverified - Verified - Verified - Unverified - | 7/14/2010 |
| 25-16-422-037-0000 25-29-209-035-0000 25-29-209-046-0000 25-29-209-007-0000 25-16-215-014-0000 25-28-102-017-0000 25-28-110-031-0000 25-29-210-008-0000 25-19-222-006-0000 25-19-222-006-0000 25-28-101-028-0000 25-28-101-028-0000 25-21-327-002-0000 25-21-327-002-0000 25-21-410-20-0000 25-21-411-029-0000 25-21-411-029-0000 25-21-411-029-0000 25-21-411-029-0000 25-21-421-038-0000 25-21-421-038-0000 25-21-421-038-0000 25-21-421-038-0000 25-21-421-038-0000 25-21-421-038-0000 25-21-421-038-0000 25-21-421-038-0000 25-21-421-038-0000 25-21-421-038-0000 25-21-421-040-0000 25-21-641-040-0000 25-16-414-040-0000 25-16-414-040-0000 | 10948 S STATE ST 854 W 122ND ST 12126 S GREEN ST 12123 S PEORIA ST 10545 S PERRY AVE 11935 S UNION AVE 12022 S LOWE AVE 846 W 120TH ST 12121 S GREEN ST 10730 S PERRY AVE 11924 S UNION AVE 11924 S UNION AVE 755 W 118TH ST 344 W 116TH ST 10565 S WENTWORTH AVE 11804 S PEORIA ST 10229 S UNION AVE 216 W 107TH ST 10724 S EGGLESTON AVE 11526 S WENTWORTH AVE 11528 S PERRY AVE 244 W 111TH PL 10856 S WENTWORTH AVE | Owned by City - | RS-3 PMD 10 PMD 10 PMD 10 RS-3 RS-3 RS-3 PMD 10 RS-3 RS-3 RS-3 C1-1 RS-3 RS-3 C1-1 RS-2 RS-2 RS-2 RS-2 RS-3 B1-1 RS-3 RS-3 RS-3 RS-3 RS-3 RS-3 RS-3 RS-3 | 34 ROSELAND 34 WEST PULLMAN 34 WEST PULLMAN 34 WEST PULLMAN 34 ROSELAND 34 WEST PULLMAN 34 MOSELAND 36 MOSELAND 37 WEST PULLMAN 38 WEST PULLMAN 39 WEST PULLMAN 30 WEST PULLMAN 30 WEST PULLMAN 31 WEST PULLMAN 32 WEST PULLMAN 34 WEST PULLMAN 36 WEST PULLMAN 37 WEST PULLMAN 38 WEST PULLMAN 39 WEST PULLMAN 30 WEST PULLMAN 30 WEST PULLMAN 31 WEST PULLMAN 32 WEST PULLMAN 33 WEST PULLMAN 34 ROSELAND 34 ROSELAND 34 ROSELAND | Partially Verified Unverified - Verified - Unverified - | 7/14/2010 |
| 25-16-422-037-0000 25-29-209-035-0000 25-29-209-046-0000 25-29-209-047-0000 25-16-215-014-0000 25-28-102-017-0000 25-28-110-031-0000 25-29-210-008-0000 25-16-404-029-0000 25-19-222-006-0000 25-21-327-002-0000 25-21-327-002-0000 25-21-327-002-0000 25-21-327-002-0000 25-21-327-002-0000 25-21-327-002-0000 25-16-213-023-0000 25-16-213-023-0000 25-16-211-023-0000 25-16-217-074-0000 25-16-217-074-0000 25-21-426-038-0000 25-21-427-019-0000 25-21-427-019-0000 25-21-427-019-0000 25-21-427-019-0000 25-21-427-019-0000 25-21-427-019-0000 25-21-427-019-0000 25-21-427-019-0000 25-21-427-019-0000 25-21-427-019-0000 25-21-410-023-0000 25-16-412-040-00000 25-16-412-040-00000 25-16-414-042-00000 25-16-414-041-00000 | 10948 S STATE ST 854 W 122ND ST 12126 S GREEN ST 12123 S PEORIA ST 10545 S PERRY AVE 11935 S UNION AVE 12022 S LOWE AVE 846 W 120TH ST 12121 S GREEN ST 10730 S PERRY AVE 11312 S HOMEWOOD AVE 11924 S UNION AVE 755 W 118TH ST 344 W 116TH ST 10565 S WENTWORTH AVE 11804 S PEORIA ST 808 W 119TH ST 10724 S EGGLESTON AVE 11626 S WENTWORTH AVE 11526 S WENTWORTH AVE 11526 S WENTWORTH AVE 11526 S WENTWORTH AVE 152 W 119TH ST 11818 S PERRY AVE 244 W 111TH PL 10856 S WENTWORTH AVE 20 W 109TH ST 10856 S WENTWORTH AVE 20 W 109TH ST | Owned by City - | RS-3 PMD 10 PMD 10 PMD 10 RS-3 RS-3 RS-3 PMD 10 RS-3 RS-3 C1-1 RS-3 RS-3 C1-1 RS-2 RS-2 RS-2 RS-2 RS-2 RS-2 RS-2 RS-3 B1-1 RS-3 RS-3 RS-3 RS-3 RS-3 RS-3 RS-3 RS-3 | 34 ROSELAND 34 WEST PULLMAN 34 WEST PULLMAN 34 WEST PULLMAN 34 ROSELAND 34 WEST PULLMAN 34 MOSELAND 34 MOSELAND 34 WEST PULLMAN 36 WEST PULLMAN 37 WEST PULLMAN 38 WEST PULLMAN 39 WEST PULLMAN 30 WEST PULLMAN 31 WEST PULLMAN 34 WEST PULLMAN 36 ROSELAND 36 ROSELAND 37 ROSELAND 37 ROSELAND 38 ROSELAND 38 ROSELAND 38 ROSELAND | Partially Verified Unverified - Verified - Verified - Unverified - | 7/14/2010 |
| 25-16-422-037-0000 25-29-209-045-0000 25-29-209-046-0000 25-29-209-07-0000 25-16-215-014-0000 25-28-102-017-0000 25-28-110-031-0000 25-28-110-031-0000 25-29-210-008-0000 25-16-404-029-0000 25-13-22-005-0000 25-21-327-002-0000 25-21-327-002-0000 25-21-327-002-0000 25-21-327-002-0000 25-21-327-002-0000 25-21-327-002-0000 25-21-327-002-0000 25-16-213-008-0000 25-16-213-008-0000 25-16-213-008-0000 25-16-217-074-0000 25-16-213-012-00000 25-16-11-028-00000 25-16-11-028-00000 25-16-11-028-00000 25-16-11-028-00000 25-16-410-028-00000 25-16-411-028-00000 25-16-411-0128-00000 25-16-411-0128-00000 25-16-411-017-00000 25-16-411-017-00000 25-16-411-017-0000000 25-16-412-040-00000 25-16-412-040-00000 25-16-412-040-00000 25-16-412-040-00000 | 10948 S STATE ST 854 W 122ND ST 12126 S GREEN ST 12123 S PEORIA ST 10545 S PERRY AVE 11935 S UNION AVE 12022 S LOWE AVE 846 W 120TH ST 12121 S GREEN ST 10730 S PERRY AVE 11312 S HOMEWOOD AVE 11312 S HOMEWOOD AVE 11924 S UNION AVE 755 W 118TH ST 344 W 116TH ST 10565 S WENTWORTH AVE 11804 S PEORIA ST 808 W 119TH ST 10229 S UNION AVE 216 W 107TH ST 10724 S EGGLESTON AVE 11526 S WENTWORTH AVE 11526 S WENTWORTH AVE 11818 S PERRY AVE 244 W 111TH PL 10856 S WENTWORTH AVE 20 W 109TH ST 309 W 109TH ST 309 W 109TH ST | Owned by City | RS-3 PMD 10 PMD 10 PMD 10 RS-3 RS-3 RS-3 PMD 10 RS-3 RS-3 PMD 10 RS-3 RS-3 C1-1 RS-3 RS-3 C1-1 RS-3 RS-3 C1-1 RS-2 RS-2 RS-2 RS-2 RS-2 RS-2 RS-3 RS-3 RS-3 RS-3 RS-3 RS-3 RS-3 RS-3 | 34 ROSELAND 34 WEST PULLMAN 34 WEST PULLMAN 34 WEST PULLMAN 36 ROSELAND 36 WEST PULLMAN 37 WEST PULLMAN 38 WEST PULLMAN 38 WEST PULLMAN 39 WEST PULLMAN 30 WEST PULLMAN 30 WEST PULLMAN 31 ROSELAND 31 ROSELAND 31 ROSELAND 31 ROSELAND 31 ROSELAND | Partially Verified Unverified - | 7/14/2010 |
| 25-16-422-037-0000 25-29-209-035-0000 25-29-209-046-0000 25-29-209-047-0000 25-16-215-014-0000 25-28-102-017-0000 25-28-110-031-0000 25-29-210-008-0000 25-19-222-006-0000 25-19-222-006-0000 25-19-222-006-0000 25-21-327-002-0000 25-21-327-002-0000 25-21-327-002-0000 25-21-327-002-0000 25-21-327-002-0000 25-21-410-035-0000 25-16-213-023-0000 25-16-213-023-0000 25-16-217-074-0000 25-16-217-074-0000 25-21-426-038-0000 25-21-427-019-0000 25-21-427-019-0000 25-21-427-019-0000 25-21-427-019-0000 25-16-412-040-0000 25-16-412-040-0000 25-16-412-040-0000 25-16-412-040-0000 25-16-412-040-0000 25-16-412-040-0000 25-16-412-040-0000 25-16-412-040-0000 25-16-412-040-0000 25-16-412-040-0000 25-16-412-040-0000 25-16-412-040-0000 25-16-412-040-0000 25-16-412-040-0000 25-16-412-040-0000 25-16-412-040-0000 25-16-412-040-0000 | 10948 S STATE ST 854 W 122ND ST 12126 S GREEN ST 12123 S PEORIA ST 10545 S PERRY AVE 11935 S UNION AVE 12022 S LOWE AVE 846 W 120TH ST 12121 S GREEN ST 10730 S PERRY AVE 11312 S HOMEWOOD AVE 11924 S UNION AVE 755 W 118TH ST 344 W 116TH ST 10565 S WENTWORTH AVE 11804 S PEORIA ST 808 W 119TH ST 10724 S EGGLESTON AVE 11626 S WENTWORTH AVE 11626 S WENTWORTH AVE 11528 S UNION AVE 125 W 119TH ST 11818 S PERRY AVE 244 W 111TH PL 10856 S WENTWORTH AVE 252 W 119TH ST 11818 S PERRY AVE 244 W 111TH PL 10856 S WENTWORTH AVE 20 W 109TH ST 309 W 109TH ST 309 W 109TH ST 309 W 109TH ST 45 W 109TH ST 45 W 109TH ST 45 W 109TH ST | Owned by City | RS-3 PMD 10 PMD 10 PMD 10 RS-3 RS-3 RS-3 RS-3 PMD 10 RS-3 RS-3 C1-1 RS-3 RS-3 C1-1 RS-2 RS-2 RS-2 RS-2 RS-2 RS-2 RS-2 RS-3 B1-1 RS-3 RS-3 RS-3 RS-3 RS-3 RS-3 RS-3 RS-3 | 34 ROSELAND 34 WEST PULLMAN 36 WEST PULLMAN 37 WEST PULLMAN 37 WEST PULLMAN 38 WEST PULLMAN 39 WEST PULLMAN 30 WEST PULLMAN 31 WEST PULLMAN 32 WEST PULLMAN 34 ROSELAND | Partially Verified Unverified - Verified - Verified - Unverified - | 7/14/2010 |
| 25-16-422-037-0000 25-29-209-035-0000 25-29-209-046-0000 25-29-209-007-0000 25-16-215-014-0000 25-28-102-017-0000 25-28-110-031-0000 25-29-2016-0000 25-29-210-008-0000 25-19-222-006-0000 25-19-222-006-0000 25-28-101-028-0000 25-21-407-00000 25-21-407-00000 25-21-407-00000 25-21-407-00000 25-21-407-00000 25-21-407-00000 25-21-407-00000 25-21-407-00000 25-21-407-00000 25-21-411-029-00000 25-21-411-029-00000 25-21-411-029-00000 25-21-427-019-00000 25-21-427-019-00000 25-21-427-019-00000 25-21-427-019-00000 25-21-427-019-0000000000000000000000000000000000 | 10948 S STATE ST 854 W 122ND ST 12126 S GREEN ST 12123 S PEORIA ST 10545 S PERRY AVE 11935 S UNION AVE 12022 S LOWE AVE 846 W 120TH ST 10730 S PERRY AVE 11312 S HOMEWOOD AVE 11312 S HOMEWOOD AVE 11324 S PEORIA ST 808 W 119TH ST 10724 S EGGLESTON AVE 11565 S WENTWORTH AVE 152 W 119TH ST 11818 S PERRY AVE 214 W 111TH PL 10856 S WENTWORTH AVE 20 W 109TH ST 309 W 109TH ST 309 W 109TH ST 45 W 109TH PL 237 W 111TH PL 666 W 112TH ST 238 W 113TH ST | Owned by City | RS-3 PMD 10 PMD 10 PMD 10 RS-3 RS-3 PMD 10 PMD 10 RS-3 RS-3 PMD 10 RS-3 RS-3 RS-3 C1-1 RS-3 RS-3 RS-3 RS-3 RS-3 RS-3 RS-3 RS-3 | 34 ROSELAND 34 WEST PULLMAN 34 WEST PULLMAN 34 WEST PULLMAN 34 ROSELAND 35 WEST PULLMAN 36 WEST PULLMAN 36 WEST PULLMAN 37 WEST PULLMAN 36 WEST PULLMAN 37 WEST PULLMAN 38 WEST PULLMAN 39 WEST PULLMAN 30 WEST PULLMAN 30 WEST PULLMAN 31 WEST PULLMAN 30 WEST PULLMAN 31 WEST PULLMAN 32 WEST PULLMAN 34 WEST PULLMAN 36 WEST PULLMAN 37 WEST PULLMAN 38 WEST PULLMAN 39 WEST PULLMAN 30 WEST PULLMAN 30 WEST PULLMAN 31 WEST PULLMAN 32 WEST PULLMAN 33 WEST PULLMAN 34 WEST PULLMAN 36 WEST PULLMAN 37 WEST PULLMAN 38 WEST PULLMAN 39 WEST PULLMAN 30 WEST PULLMAN 30 WEST PULLMAN 31 WEST PULLMAN 32 WEST PULLMAN 33 WEST PULLMAN 34 WEST PULLMAN 35 WEST PULLMAN 36 WEST PULLMAN 37 WEST PULLMAN 37 WEST PULLMAN 38 WEST PULLMAN 39 WEST PULLMAN 30 WEST PULLMAN 30 WEST PULLMAN 31 WEST PULLMAN 32 WEST PULLMAN 33 WEST PULLMAN 34 WEST PULLMAN 35 WEST PULLMAN 36 WEST PULLMAN 37 WEST PULLMAN 37 WEST PULLMAN 38 WEST PULLMAN 39 WEST PULLMAN 30 WEST PULLMAN 30 WEST PULLMAN 31 WEST PULLMAN 32 WEST PULLMAN 33 WEST PULLMAN 34 WEST PULLMAN 35 WEST PULLMAN 36 WEST PULLMAN 37 WEST PULLMAN 37 WEST PULLMAN 38 WEST PULLMAN 39 WEST PULLMAN 30 WEST PULLMAN 30 WEST PULLMAN 30 WEST PULLMAN 30 WEST PULLMAN 31 WEST PULLMAN 32 WEST PULLMAN 33 WEST PULLMAN 34 WEST PULLMAN 35 WEST PULLMAN 36 WEST PULLMAN 37 WEST PULLMAN 37 WEST PULLMAN 38 WEST PULLMAN 39 WEST PULLMAN 30 WEST PULLMAN 31 WEST PULLMAN 31 WEST PULLMAN 32 WEST PULLMAN 33 WEST PULLMAN 34 WEST PULLMAN 36 WEST PULLMAN 37 WEST PULLMAN 37 WEST PULLMAN 38 WEST PULLMAN 39 WEST PULLMAN 30 WES | Partially Verified Unverified - Unverified - Unverified - Verified Unverified - | 7/14/2010 |
| 25-16-422-037-0000 25-29-209-035-0000 25-29-209-046-0000 25-29-209-007-0000 25-16-215-014-0000 25-28-102-017-0000 25-28-110-031-0000 25-28-110-031-0000 25-29-210-008-0000 25-19-2120-008-0000 25-19-2120-008-0000 25-21-327-002-0000 25-21-327-002-0000 25-21-327-002-0000 25-21-327-002-0000 25-21-327-002-0000 25-21-327-002-0000 25-21-327-002-0000 25-21-327-002-0000 25-21-327-002-0000 25-21-327-002-0000 25-21-327-002-0000 25-21-327-0000 25-21-327-0000 25-21-327-0000 25-21-411-029-0000 25-21-428-038-0000 25-21-428-038-0000 25-21-428-038-0000 25-21-428-038-0000 25-21-428-038-0000 25-21-21021-023-00000 25-21-21021-023-00000 25-21-21021-023-00000 25-21-21021-023-00000 25-21-21021-023-00000 25-21-2105-006-00000 25-21-2105-006-00000 25-21-2105-006-00000 25-21-21-207-021-00000 25-21-21-207-021-00000 25-21-21-303-008-00000 | 10948 S STATE ST 854 W 122ND ST 12125 S GREEN ST 12123 S PEORIA ST 10545 S PERRY AVE 11935 S UNION AVE 12022 S LOWE AVE 846 W 120TH ST 12121 S GREEN ST 10730 S PERRY AVE 11312 S HOMEWOOD AVE 11924 S UNION AVE 755 W 118TH ST 344 W 116TH ST 10565 S WENTWORTH AVE 11804 S PEORIA ST 10229 S UNION AVE 216 W 107TH ST 10724 S EGGLESTON AVE 11626 S WENTWORTH AVE 1128 W 119TH ST 11818 S PERRY AVE 244 W 111TH PL 10856 S WENTWORTH AVE 120 W 109TH ST 309 W 111TH PL 66 W 111TH PL 66 W 111TH PL 66 W 111TH ST 288 W 113TH ST 10717 S GLENROY AVE | Owned by City | RS-3 PMD 10 PMD 10 PMD 10 RS-3 RS-3 RS-3 PMD 10 RS-3 RS-3 RS-3 C1-1 RS-3 RS-3 C1-1 RS-2 RS-3 RS-3 C1-1 RS-2 RS-3 RS-3 RS-3 RS-3 RS-3 RS-3 RS-3 RS-3 | 34 ROSELAND 34 WEST PULLMAN 34 WEST PULLMAN 34 WEST PULLMAN 34 ROSELAND 34 WEST PULLMAN 34 WEST PULLMAN 34 WEST PULLMAN 34 WEST PULLMAN 36 WEST PULLMAN 36 WEST PULLMAN 37 WEST PULLMAN 37 WEST PULLMAN 38 WEST PULLMAN 39 WEST PULLMAN 30 WEST PULLMAN 30 WEST PULLMAN 30 WEST PULLMAN 31 WEST PULLMAN 32 WEST PULLMAN 33 WEST PULLMAN 34 WEST PULLMAN 34 WEST PULLMAN 36 WEST PULLMAN 37 WEST PULLMAN 38 WEST PULLMAN 39 WEST PULLMAN 30 WEST PULLMAN 30 WEST PULLMAN 31 WEST PULLMAN 32 WEST PULLMAN 33 WEST PULLMAN 34 WEST PULLMAN 36 ROSELAND 37 WEST PULLMAN 37 WEST PULLMAN 38 WEST PULLMAN 39 WEST PULLMAN 39 WEST PULLMAN 30 WEST PULLMAN 31 WEST PULLMAN 32 WEST PULLMAN 33 WEST PULLMAN 34 WEST PULLMAN 36 ROSELAND 37 WEST PULLMAN 37 WEST PULLMAN 38 WEST PULLMAN 39 WEST PULLMAN 39 WEST PULLMAN 30 WEST PULLMAN 30 WEST PULLMAN 31 WEST PULLMAN 32 WEST PULLMAN 33 WEST PULLMAN 34 WOSELAND 35 WEST PULLMAN 36 WEST PULLMAN 37 WEST PULLMAN 38 WEST PULLMAN 39 WEST PULLMAN 39 WEST PULLMAN 30 WEST PULLMAN 30 WEST PULLMAN 31 WEST PULLMAN 32 WEST PULLMAN 34 WEST PULLMAN 35 WEST PULLMAN 36 WEST PULLMAN 37 WEST PULLMAN 37 WEST PULLMAN 38 WEST PULLMAN 39 WEST PULLMAN 30 WEST PULLMAN 30 WEST PULLMAN 31 WEST PULLMAN 32 WEST PULLMAN 33 WEST PULLMAN 34 WEST PULLMAN 35 WEST PULLMAN 36 WEST PULLMAN 37 WEST PULLMAN 37 WEST PULLMAN 38 WEST PULLMAN 39 WEST PULLMAN 30 WEST PULLMAN 30 WEST PULLMAN 30 WEST PULLMAN 30 WEST PULLMAN 31 WEST PULLMAN 31 WEST PULLMAN 32 WEST PULLMAN 34 WEST PULLMAN 35 WEST PULLMAN 36 WEST PULLMAN 37 WEST PULLMAN 37 WEST PULLMAN 38 WEST PULLMAN 39 WEST PULLMAN 30 WEST PULLMAN 30 WEST PULLMAN 31 WEST PULLMAN 31 WEST PULLMAN 31 WEST PULLMAN 31 WEST PULLMAN 32 WEST PULLMAN 34 WEST PULLMAN 34 WEST PULLMAN 35 WEST PULLMAN 36 WEST PULLMAN 37 WEST PULLMAN 37 WEST PULLMAN 38 WEST PULLMAN 38 WEST PULLMAN 39 WEST PULLMAN 30 WEST PULLMAN 31 WEST PULLMAN 31 WEST PULLMAN 31 WEST PULLMAN 34 WEST PULLMAN 35 WEST PULLMAN 36 WEST PULLMAN 37 WEST PULLMAN 37 WEST PULLMAN 38 | Partially Verified Unverified - | 7/14/2010 |
| 25-16-422-037-0000 25-29-209-035-0000 25-29-209-046-0000 25-29-209-047-0000 25-16-215-014-0000 25-28-102-017-0000 25-28-110-031-0000 25-29-210-008-0000 25-19-222-006-0000 25-19-222-006-0000 25-21-327-002-0000 25-21-327-002-0000 25-21-327-002-0000 25-21-327-002-0000 25-21-327-002-0000 25-21-327-002-0000 25-21-327-002-0000 25-21-327-002-0000 25-21-327-002-0000 25-21-327-002-0000 25-16-217-074-0000 25-21-426-038-0000 25-21-427-019-0000 25-21-427-019-0000 25-21-427-019-0000 25-21-427-019-0000 25-16-412-040-0000 25-16-412-040-0000 25-16-412-040-0000 25-16-412-012-0000 25-21-213-024-0000 25-21-213-024-00000 25-21-213-024-00000 25-21-21-3024-00000 25-21-213-024-00000 25-21-213-024-00000 25-21-213-024-00000 25-21-213-024-00000 25-21-213-024-00000 25-21-213-024-00000 25-21-213-008-00000 25-16-202-012-0000 | 10948 S STATE ST 854 W 122ND ST 12126 S GREEN ST 12123 S PEORIA ST 10545 S PERRY AVE 11935 S UNION AVE 12022 S LOWE AVE 846 W 120TH ST 12121 S GREEN ST 10730 S PERRY AVE 11312 S HOMEWOOD AVE 11924 S UNION AVE 755 W 118TH ST 344 W 116TH ST 10565 S WENTWORTH AVE 11804 S PEORIA ST 808 W 119TH ST 10724 S EGGLESTON AVE 11625 S UNION AVE 11626 S WENTWORTH AVE 11626 S WENTWORTH AVE 11818 S PERRY AVE 244 W 111TH PL 10856 S WENTWORTH AVE 122 W 109TH ST 109TH | Owned by City - | RS-3 PMD 10 PMD 10 PMD 10 RS-3 RS-3 RS-3 RS-3 PMD 10 RS-3 RS-3 C1-1 RS-3 RS-3 C1-1 RS-3 RS-3 RS-3 C1-1 RS-3 RS-3 RS-3 RS-3 RS-3 RS-3 RS-3 RS-3 | 34 ROSELAND 34 WEST PULLMAN 34 WEST PULLMAN 34 WEST PULLMAN 36 ROSELAND 36 WEST PULLMAN 36 WEST PULLMAN 36 WEST PULLMAN 37 WEST PULLMAN 37 WEST PULLMAN 38 ROSELAND 39 WEST PULLMAN 39 WEST PULLMAN 30 WEST PULLMAN 30 WEST PULLMAN 30 WEST PULLMAN 31 WEST PULLMAN 32 WEST PULLMAN 33 WEST PULLMAN 34 WEST PULLMAN 34 WEST PULLMAN 34 WEST PULLMAN 36 WEST PULLMAN 37 WEST PULLMAN 38 WEST PULLMAN 39 WEST PULLMAN 30 WEST PULLMAN 30 WEST PULLMAN 31 WEST PULLMAN 32 WEST PULLMAN 33 WEST PULLMAN 34 WEST PULLMAN 35 WEST PULLMAN 36 ROSELAND 37 ROSELAND 38 ROSELAND 39 ROSELAND 31 ROSELAND 34 ROSELAND | Partially Verified Unverified - Verified - Verified - Unverified - | 7/14/2010 |
| 25-16-422-037-0000 25-29-209-035-0000 25-29-209-046-0000 25-29-209-007-0000 25-16-215-014-0000 25-28-102-017-0000 25-28-110-031-0000 25-29-210-008-0000 25-16-404-029-0000 25-19-222-006-0000 25-28-101-038-0000 25-21-400-035-0000 25-21-432-002-0000 25-21-432-002-0000 25-21-432-002-0000 25-21-432-002-0000 25-21-432-002-0000 25-21-432-003-0000 25-21-432-003-0000 25-21-432-003-0000 25-21-432-003-0000 25-21-431-032-0000 25-21-431-032-0000 25-21-431-032-0000 25-21-431-032-0000 25-21-431-032-0000 25-21-431-032-0000 25-21-431-032-0000 25-21-31-313-032-0000 25-21-31-313-032-0000 25-21-31-313-032-0000 25-21-31-303-00000 25-21-31-303-00000 25-21-31-303-000000 25-21-31-303-0000000 25-21-31-303-00000000000000000000000000000 | 10948 S STATE ST 854 W 122ND ST 12125 S GREEN ST 12123 S PEORIA ST 12123 S PEORIA ST 12123 S PEORIA ST 10545 S PERRY AVE 11935 S UNION AVE 12022 S LOWE AVE 846 W 120TH ST 12121 S GREEN ST 10730 S PERRY AVE 11924 S UNION AVE 755 W 118TH ST 344 W 116TH ST 10565 S WENTWORTH AVE 11804 S PEORIA ST 808 W 119TH ST 10229 S UNION AVE 216 W 107TH ST 10724 S EGGLESTON AVE 11626 S WENTWORTH AVE 11818 S PERRY AVE 244 W 111TH PL 10856 S WENTWORTH AVE 20 W 109TH ST 309 W 109TH ST 309 W 109TH ST 309 W 109TH ST 45 W 109TH PL 237 W 111TH PL 66 W 112TH ST 238 W 113TH PL 66 W 112TH ST 238 W 113TH ST 10717 S GLENROY AVE 121 W 103RD ST 140 W 103RD ST 140 W 103RD ST 140 W 103RD ST | Owned by City | RS-3 PMD 10 PMD 10 PMD 10 RS-3 RS-3 PMD 10 PMD 10 RS-3 RS-3 PMD 10 RS-3 RS-3 C1-1 RS-3 RS-3 C1-1 RS-2 RS-2 RS-2 RS-2 RS-3 B1-1 RS-3 RS-3 RS-3 RS-3 RS-3 RS-3 RS-3 RS-3 | 34 ROSELAND 34 WEST PULLMAN 34 WEST PULLMAN 34 WEST PULLMAN 34 ROSELAND 36 WEST PULLMAN 36 WEST PULLMAN 36 WEST PULLMAN 37 WEST PULLMAN 36 WEST PULLMAN 37 WEST PULLMAN 38 WEST PULLMAN 39 WEST PULLMAN 30 WEST PULLMAN 30 WEST PULLMAN 31 WEST PULLMAN 32 WEST PULLMAN 33 WEST PULLMAN 34 WEST PULLMAN 36 WEST PULLMAN 37 WEST PULLMAN 38 WEST PULLMAN 39 WEST PULLMAN 30 WEST PULLMAN 30 WEST PULLMAN 31 WEST PULLMAN 32 WEST PULLMAN 33 WEST PULLMAN 34 WEST PULLMAN 36 WEST PULLMAN 37 WEST PULLMAN 37 WEST PULLMAN 38 WEST PULLMAN 39 WEST PULLMAN 30 WEST PULLMAN 30 WEST PULLMAN 31 WEST PULLMAN 32 WEST PULLMAN 33 WEST PULLMAN 34 WEST PULLMAN 36 WEST PULLMAN 37 WEST PULLMAN 37 WEST PULLMAN 38 WEST PULLMAN 39 WEST PULLMAN 30 WEST PULLMAN 30 WEST PULLMAN 31 WEST PULLMAN 32 WEST PULLMAN 33 WEST PULLMAN 34 WEST PULLMAN 36 WEST PULLMAN 37 WEST PULLMAN 37 WEST PULLMAN 38 WEST PULLMAN 39 WEST PULLMAN 30 WEST PULLMAN 30 WEST PULLMAN 31 WEST PULLMAN 32 WEST PULLMAN 33 WEST PULLMAN 34 WEST PULLMAN 36 WEST PULLMAN 37 WEST PULLMAN 37 WEST PULLMAN 38 WEST PULLMAN 39 WEST PULLMAN 30 WEST PULLMAN 30 WEST PULLMAN 30 WEST PULLMAN 31 WEST PULLMAN 32 WEST PULLMAN 33 WEST PULLMAN 34 WEST PULLMAN 35 WEST PULLMAN 36 WEST PULLMAN 37 WEST PULLMAN 37 WEST PULLMAN 38 WEST PULLMAN 39 WEST PULLMAN 30 WEST PULLMAN 30 WEST PULLMAN 30 WEST PULLMAN 30 WEST PULLMAN 31 WEST PULLMAN 31 WEST PULLMAN 32 WEST PULLMAN 33 WEST PULLMAN 34 WEST PULLMAN 35 WEST PULLMAN 36 WEST PULLMAN 37 WEST PULLMAN 37 WEST PULLMAN 38 WEST PULLMAN 39 WEST PULLMAN 30 WEST PULLMAN 30 WEST PULLMAN 31 WEST PULLMAN 32 WEST PULLMAN 34 WEST PULLMAN 35 WEST PULLMAN 36 WEST PULLMAN 37 WEST PULLMAN 37 WEST PULLMAN 38 WEST PULLMAN 38 WEST PULLMAN 39 WEST PULLMAN 30 WEST PULLMAN 30 WEST PULLMAN 30 WEST PULLMAN 30 WEST PULLMAN 31 WEST PULLMAN 31 WEST PULLMAN 31 WEST PULLMAN 31 WEST PULLMAN 36 WEST PULLMAN 37 WEST PULLMAN 37 WES | Partially Verified Unverified - | 7/14/2010 |
| 25-16-422-037-0000 25-29-209-035-0000 25-29-209-046-0000 25-29-209-007-0000 25-16-215-014-0000 25-28-102-017-0000 25-28-110-031-0000 25-28-110-031-0000 25-29-210-008-0000 25-18-10-028-0000 25-18-10-028-0000 25-28-101-028-0000 25-28-101-028-0000 25-21-327-002-0000 25-21-327-002-0000 25-21-327-002-0000 25-21-421-017-0000 25-20-421-017-0000 25-20-421-031-0000 25-16-217-074-0000 25-16-217-074-0000 25-21-421-038-0000 25-21-421-038-0000 25-21-421-038-0000 25-21-421-038-0000 25-21-411-029-0000 25-21-411-029-0000 25-21-21-021-0000 25-16-415-017-0000 25-16-415-017-0000 25-16-415-017-0000 25-16-415-017-0000 25-16-415-017-0000 25-16-415-017-0000 25-16-415-017-0000 25-16-415-017-0000 25-16-415-017-0000 25-16-202-018-0000 25-16-202-018-0000 25-16-202-018-0000 25-16-202-018-0000 25-16-202-018-0000 25-16-202-018-0000 25-16-202-018-0000 25-16-202-018-0000 25-16-202-018-0000 25-16-202-018-0000 | 10948 S STATE ST 854 W 122ND ST 12125 S GREEN ST 12125 S PEORIA ST 12125 S PEORIA ST 10545 S PERRY AVE 11935 S UNION AVE 12022 S LOWE AVE 846 W 120TH ST 12121 S GREEN ST 10730 S PERRY AVE 11312 S HOMEWOOD AVE 11924 S UNION AVE 755 W 118TH ST 344 W 116TH ST 10565 S WENTWORTH AVE 11804 S PEORIA ST 10229 S UNION AVE 216 W 107TH ST 10724 S EGGLESTON AVE 11626 S WENTWORTH AVE 152 W 119TH ST 1318 S PERRY AVE 244 W 111TH PL 10856 S WENTWORTH AVE 25 W 119TH ST 309 W 109TH ST | Owned by City | RS-3 PMD 10 PMD 10 PMD 10 RS-3 RS-3 RS-3 PMD 10 RS-3 RS-3 RS-3 C1-1 RS-3 RS-3 C1-1 RS-2 RS-3 RS-3 C1-1 RS-2 RS-3 RS-3 RS-3 RS-3 RS-3 RS-3 RS-3 RS-3 | 34 ROSELAND 34 WEST PULLMAN 34 WEST PULLMAN 34 WEST PULLMAN 34 ROSELAND 34 WEST PULLMAN 34 MOSELAND 34 MOSELAND 35 WEST PULLMAN 36 WEST PULLMAN 37 WEST PULLMAN 38 WEST PULLMAN 39 WEST PULLMAN 30 WEST PULLMAN 30 WEST PULLMAN 31 WEST PULLMAN 32 WEST PULLMAN 34 WEST PULLMAN 34 WEST PULLMAN 36 WEST PULLMAN 37 WEST PULLMAN 38 WEST PULLMAN 39 WEST PULLMAN 30 WEST PULLMAN 30 WEST PULLMAN 31 WEST PULLMAN 32 WEST PULLMAN 33 WEST PULLMAN 34 ROSELAND 35 ROSELAND 36 ROSELAND 37 ROSELAND 37 ROSELAND 38 ROSELAND 39 ROSELAND 39 ROSELAND 31 ROSELAND 31 ROSELAND 31 ROSELAND 32 ROSELAND 33 ROSELAND 34 ROSELAND 35 ROSELAND 36 ROSELAND 37 ROSELAND 37 ROSELAND 38 ROSELAND 39 ROSELAND 30 ROSELAND 31 ROSELAND 31 ROSELAND 32 ROSELAND 34 ROSELAND 34 ROSELAND 34 ROSELAND 35 ROSELAND 36 ROSELAND 37 ROSELAND 37 ROSELAND 38 ROSELAND 38 ROSELAND 39 ROSELAND 30 ROSELAND 31 ROSELAND 31 ROSELAND 32 ROSELAND 34 ROSELAND 34 ROSELAND | Partially Verified Unverified - Verified - Verified - Unverified - | 7/14/2010 |
| 25-16-422-037-0000 25-29-209-035-0000 25-29-209-046-0000 25-29-209-007-0000 25-16-215-014-0000 25-28-102-017-0000 25-28-110-031-0000 25-29-210-008-0000 25-16-404-029-0000 25-19-222-006-0000 25-28-101-038-0000 25-21-400-035-0000 25-21-432-002-0000 25-21-432-002-0000 25-21-432-002-0000 25-21-432-002-0000 25-21-432-002-0000 25-21-432-003-0000 25-21-432-003-0000 25-21-432-003-0000 25-21-432-003-0000 25-21-431-032-0000 25-21-431-032-0000 25-21-431-032-0000 25-21-431-032-0000 25-21-431-032-0000 25-21-431-032-0000 25-21-431-032-0000 25-21-31-313-032-0000 25-21-31-313-032-0000 25-21-31-313-032-0000 25-21-31-303-00000 25-21-31-303-00000 25-21-31-303-000000 25-21-31-303-0000000 25-21-31-303-00000000000000000000000000000 | 10948 S STATE ST 854 W 122ND ST 12125 S GREEN ST 12123 S PEORIA ST 12123 S PEORIA ST 12123 S PEORIA ST 10545 S PERRY AVE 11935 S UNION AVE 12022 S LOWE AVE 846 W 120TH ST 12121 S GREEN ST 10730 S PERRY AVE 11924 S UNION AVE 755 W 118TH ST 344 W 116TH ST 10565 S WENTWORTH AVE 11804 S PEORIA ST 808 W 119TH ST 10229 S UNION AVE 216 W 107TH ST 10724 S EGGLESTON AVE 11626 S WENTWORTH AVE 11818 S PERRY AVE 244 W 111TH PL 10856 S WENTWORTH AVE 20 W 109TH ST 309 W 109TH ST 309 W 109TH ST 309 W 109TH ST 45 W 109TH PL 237 W 111TH PL 66 W 112TH ST 238 W 113TH PL 66 W 112TH ST 238 W 113TH ST 10717 S GLENROY AVE 121 W 103RD ST 140 W 103RD ST 140 W 103RD ST 140 W 103RD ST | Owned by City | RS-3 PMD 10 PMD 10 PMD 10 RS-3 RS-3 RS-3 RS-3 PMD 10 RS-3 RS-3 C1-1 RS-3 RS-3 C1-1 RS-3 RS-3 RS-3 RS-3 RS-3 RS-3 RS-3 RS-3 | 34 ROSELAND 34 WEST PULLMAN 34 WEST PULLMAN 34 WEST PULLMAN 34 ROSELAND 36 WEST PULLMAN 36 WEST PULLMAN 36 WEST PULLMAN 37 WEST PULLMAN 36 WEST PULLMAN 37 WEST PULLMAN 38 WEST PULLMAN 39 WEST PULLMAN 30 WEST PULLMAN 30 WEST PULLMAN 31 WEST PULLMAN 32 WEST PULLMAN 33 WEST PULLMAN 34 WEST PULLMAN 36 WEST PULLMAN 37 WEST PULLMAN 38 WEST PULLMAN 39 WEST PULLMAN 30 WEST PULLMAN 30 WEST PULLMAN 31 WEST PULLMAN 32 WEST PULLMAN 33 WEST PULLMAN 34 WEST PULLMAN 36 WEST PULLMAN 37 WEST PULLMAN 37 WEST PULLMAN 38 WEST PULLMAN 39 WEST PULLMAN 30 WEST PULLMAN 30 WEST PULLMAN 31 WEST PULLMAN 32 WEST PULLMAN 33 WEST PULLMAN 34 WEST PULLMAN 36 WEST PULLMAN 37 WEST PULLMAN 37 WEST PULLMAN 38 WEST PULLMAN 39 WEST PULLMAN 30 WEST PULLMAN 30 WEST PULLMAN 31 WEST PULLMAN 32 WEST PULLMAN 33 WEST PULLMAN 34 WEST PULLMAN 36 WEST PULLMAN 37 WEST PULLMAN 37 WEST PULLMAN 38 WEST PULLMAN 39 WEST PULLMAN 30 WEST PULLMAN 30 WEST PULLMAN 31 WEST PULLMAN 32 WEST PULLMAN 33 WEST PULLMAN 34 WEST PULLMAN 36 WEST PULLMAN 37 WEST PULLMAN 37 WEST PULLMAN 38 WEST PULLMAN 39 WEST PULLMAN 30 WEST PULLMAN 30 WEST PULLMAN 30 WEST PULLMAN 31 WEST PULLMAN 32 WEST PULLMAN 33 WEST PULLMAN 34 WEST PULLMAN 35 WEST PULLMAN 36 WEST PULLMAN 37 WEST PULLMAN 37 WEST PULLMAN 38 WEST PULLMAN 39 WEST PULLMAN 30 WEST PULLMAN 30 WEST PULLMAN 30 WEST PULLMAN 30 WEST PULLMAN 31 WEST PULLMAN 31 WEST PULLMAN 32 WEST PULLMAN 33 WEST PULLMAN 34 WEST PULLMAN 35 WEST PULLMAN 36 WEST PULLMAN 37 WEST PULLMAN 37 WEST PULLMAN 38 WEST PULLMAN 39 WEST PULLMAN 30 WEST PULLMAN 30 WEST PULLMAN 31 WEST PULLMAN 32 WEST PULLMAN 34 WEST PULLMAN 35 WEST PULLMAN 36 WEST PULLMAN 37 WEST PULLMAN 37 WEST PULLMAN 38 WEST PULLMAN 38 WEST PULLMAN 39 WEST PULLMAN 30 WEST PULLMAN 30 WEST PULLMAN 30 WEST PULLMAN 30 WEST PULLMAN 31 WEST PULLMAN 31 WEST PULLMAN 31 WEST PULLMAN 31 WEST PULLMAN 36 WEST PULLMAN 37 WEST PULLMAN 37 WES | Partially Verified Unverified - | 7/14/2010 |
| 25-16-422-037-0000 25-29-209-035-0000 25-29-209-046-0000 25-29-209-007-0000 25-16-215-014-0000 25-28-102-017-0000 25-28-110-031-0000 25-28-110-031-0000 25-29-210-008-0000 25-18-10-028-0000 25-18-10-028-0000 25-28-101-028-0000 25-28-101-028-0000 25-21-327-002-0000 25-21-327-002-0000 25-21-327-002-0000 25-21-421-017-0000 25-20-421-017-0000 25-20-421-031-0000 25-16-217-074-0000 25-16-217-074-0000 25-21-421-038-0000 25-21-421-038-0000 25-21-421-038-0000 25-21-421-038-0000 25-21-411-029-0000 25-21-411-029-0000 25-21-21-021-0000 25-16-415-017-0000 25-16-415-017-0000 25-16-415-017-0000 25-16-415-017-0000 25-16-415-017-0000 25-16-415-017-0000 25-16-415-017-0000 25-16-415-017-0000 25-16-415-017-0000 25-16-202-018-0000 25-16-202-018-0000 25-16-202-018-0000 25-16-202-018-0000 25-16-202-018-0000 25-16-202-018-0000 25-16-202-018-0000 25-16-202-018-0000 25-16-202-018-0000 25-16-202-018-0000 | 10948 S STATE ST 854 W 122ND ST 12125 S GREEN ST 12125 S PEORIA ST 12125 S PEORIA ST 10545 S PERRY AVE 11935 S UNION AVE 12022 S LOWE AVE 846 W 120TH ST 12121 S GREEN ST 10730 S PERRY AVE 11312 S HOMEWOOD AVE 11924 S UNION AVE 755 W 118TH ST 344 W 116TH ST 10565 S WENTWORTH AVE 11804 S PEORIA ST 10229 S UNION AVE 216 W 107TH ST 10724 S EGGLESTON AVE 11626 S WENTWORTH AVE 152 W 119TH ST 1318 S PERRY AVE 244 W 111TH PL 10856 S WENTWORTH AVE 25 W 119TH ST 309 W 109TH ST | Owned by City | RS-3 PMD 10 PMD 10 PMD 10 RS-3 RS-3 RS-3 PMD 10 RS-3 RS-3 RS-3 C1-1 RS-3 RS-3 C1-1 RS-2 RS-3 RS-3 C1-1 RS-2 RS-3 RS-3 RS-3 RS-3 RS-3 RS-3 RS-3 RS-3 | 34 ROSELAND 34 WEST PULLMAN 34 WEST PULLMAN 34 WEST PULLMAN 34 ROSELAND 34 WEST PULLMAN 34 MOSELAND 34 MOSELAND 35 WEST PULLMAN 36 WEST PULLMAN 37 WEST PULLMAN 38 WEST PULLMAN 39 WEST PULLMAN 30 WEST PULLMAN 30 WEST PULLMAN 31 WEST PULLMAN 32 WEST PULLMAN 34 WEST PULLMAN 34 WEST PULLMAN 36 WEST PULLMAN 37 WEST PULLMAN 38 WEST PULLMAN 39 WEST PULLMAN 30 WEST PULLMAN 30 WEST PULLMAN 31 WEST PULLMAN 32 WEST PULLMAN 33 WEST PULLMAN 34 ROSELAND 35 ROSELAND 36 ROSELAND 37 ROSELAND 37 ROSELAND 38 ROSELAND 39 ROSELAND 39 ROSELAND 31 ROSELAND 31 ROSELAND 31 ROSELAND 32 ROSELAND 33 ROSELAND 34 ROSELAND 35 ROSELAND 36 ROSELAND 37 ROSELAND 37 ROSELAND 38 ROSELAND 39 ROSELAND 30 ROSELAND 31 ROSELAND 31 ROSELAND 32 ROSELAND 34 ROSELAND 34 ROSELAND 34 ROSELAND 35 ROSELAND 36 ROSELAND 37 ROSELAND 37 ROSELAND 38 ROSELAND 38 ROSELAND 39 ROSELAND 30 ROSELAND 31 ROSELAND 31 ROSELAND 32 ROSELAND 34 ROSELAND 34 ROSELAND | Partially Verified Unverified - Verified - Verified - Unverified - | 7/14/2010 |
| 25-16-422-037-0000 25-29-209-045-0000 25-29-209-046-0000 25-29-209-047-0000 25-16-215-014-0000 25-28-102-017-0000 25-28-110-031-0000 25-29-210-008-0000 25-19-222-006-0000 25-19-222-006-0000 25-19-222-006-0000 25-21-327-002-0000 25-21-327-002-0000 25-21-327-002-0000 25-21-327-002-0000 25-21-327-002-0000 25-16-213-023-0000 25-16-213-023-0000 25-16-217-074-0000 25-16-217-074-0000 25-16-217-074-0000 25-16-412-040-0000 25-16-412-040-0000 25-16-412-040-0000 25-16-412-040-0000 25-16-412-040-0000 25-16-412-040-0000 25-16-412-040-0000 25-16-412-040-0000 25-16-210-038-0000 25-16-210-038-0000 25-16-210-038-0000 25-16-210-038-0000 25-16-210-038-0000 25-16-210-038-0000 25-16-210-038-0000 25-16-210-038-0000 25-16-210-038-0000 25-16-210-038-0000 25-16-210-040-0000 25-16-202-044-0000 25-16-202-044-00000 25-16-202-044-00000 25-16-202-044-00000 25-16-202-044-00000 25-16-202-044-00000 25-16-202-044-00000 25-16-202-044-00000 | 10948 S STATE ST 854 W 122ND ST 12126 S GREEN ST 12123 S PEORIA ST 10545 S PERRY AVE 11935 S UNION AVE 12022 S LOWE AVE 846 W 120TH ST 12121 S GREEN ST 10730 S PERRY AVE 11312 S HOMEWOOD AVE 11924 S UNION AVE 755 W 118TH ST 344 W 116TH ST 10565 S WENTWORTH AVE 11804 S PEORIA ST 808 W 119TH ST 10724 S EGGLESTON AVE 11625 S UNION AVE 11626 S WENTWORTH AVE 11626 S WENTWORTH AVE 11818 S PERRY AVE 244 W 111TH PL 10856 S WENTWORTH AVE 152 W 119TH ST 11818 S PERRY AVE 244 W 111TH PL 10856 S WENTWORTH AVE 152 W 109TH ST 309 W 109TH ST 309 W 109TH ST 109TH ST 110TH ST 111TH PL 1066 W 112TH ST 238 W 113TH ST 10717 S GLENROY AVE 121 W 103RD ST 140 W 103RD PL 1210 W 119TH ST 1410 W 103RD PL 1210 W 119TH ST | Owned by City | RS-3 PMD 10 PMD 10 PMD 10 RS-3 RS-3 RS-3 RS-3 PMD 10 RS-3 RS-3 C1-1 RS-3 RS-3 C1-1 RS-3 RS-3 RS-3 RS-3 RS-3 RS-3 RS-3 RS-3 | 34 ROSELAND 34 WEST PULLMAN 36 WEST PULLMAN 37 WEST PULLMAN 37 WEST PULLMAN 38 WEST PULLMAN 39 WEST PULLMAN 30 WEST PULLMAN 30 WEST PULLMAN 31 WEST PULLMAN 32 WEST PULLMAN 33 ROSELAND 34 ROSELAND 35 ROSELAND 36 ROSELAND 37 ROSELAND 37 ROSELAND 38 ROSELAND 39 ROSELAND 31 ROSELAND 31 ROSELAND 32 ROSELAND 34 ROSELAND 34 ROSELAND 35 ROSELAND 36 ROSELAND 37 ROSELAND 37 ROSELAND 38 ROSELAND 39 ROSELAND 30 ROSELAND 31 ROSELAND 31 ROSELAND 32 ROSELAND 34 ROSELAND 34 ROSELAND 35 ROSELAND 36 ROSELAND 37 ROSELAND 37 ROSELAND 38 ROSELAND 38 ROSELAND 39 ROSELAND 30 ROSELAND 30 ROSELAND 31 ROSELAND 31 ROSELAND 32 ROSELAND 33 ROSELAND 34 ROSELAND 34 ROSELAND 34 ROSELAND 35 ROSELAND 36 ROSELAND 36 ROSELAND 37 ROSELAND 38 ROSELAND | Partially Verified Unverified - | 7/14/2010 |
| 25-16-422-037-0000 25-29-209-035-0000 25-29-209-046-0000 25-29-209-007-0000 25-16-215-014-0000 25-28-102-017-0000 25-28-110-031-0000 25-29-210-008-0000 25-16-404-029-0000 25-16-404-029-0000 25-12-327-002-0000 25-21-327-002-0000 25-21-327-002-0000 25-21-327-002-0000 25-21-407-0000 25-21-407-0000 25-21-407-0000 25-21-407-0000 25-21-408-0000 25-21-408-0000 25-21-408-0000 25-21-411-029-0000 25-21-411-029-0000 25-21-426-038-0000 25-21-426-038-0000 25-21-411-029-0000 25-21-426-038-0000 25-21-217-078-0000 25-21-217-078-0000 25-21-217-078-0000 25-21-217-078-0000 25-21-217-078-0000 25-21-218-028-0000 25-21-218-028-0000 25-21-238-028-0000 25-21-238-028-0000 25-21-238-028-0000 25-21-238-028-0000 25-238-038-0000 25-238-038-0000 25-238-038-0000 25-238-038-0000 25-238-038-0000 25-238-038-0000 25-238-038-0000 25-238-038-0000 25-238-038-0000 25-238-038-0000 25-238-038-0000 25-238-038-0000 25-238-038-0000 25-238-038-0000 25-238-038-0000 25-238-038-0000 25-238-038-0000 25-238-038-0000 25-238-038-0000 25-238-038-0000 25-238-038-0000 25-238-038-0000 25-238-038-0000 25-238-038-0000 25-238-038-0000 25-238-038-0000 25-238-038-0000 25-238-038-0000 25-238-038-0000 25-238-038-0000 25-238-038-0000 25-238-038-0000 25-238-038-0000 25-238-038-0000 25-238-038-0000 25-238-038-0000 25-238-038-0000 25-238-038-0000 25-238-038-0000 25-238-038-0000 25-238-038-0000 25-238-038-0000 25-238-038-0000 25-238-038-0000 25-238-038-0000 25-238-038-0000 25-238-038-0000 25-238-038-0000 25-238-038-0000 25-238-038-0000 25-238-038-0000 25-238-038-0000 25-238-038-0000 25-238-038-0000 25-238-038-0000 25-238-038-0000 25-238-038-0000 | 10948 S STATE ST 854 W 122ND ST 12125 S GREEN ST 12123 S PEORIA ST 10545 S PERRY AVE 11935 S UNION AVE 12022 S LOWE AVE 846 W 120TH ST 12121 S GREEN ST 10730 S PERRY AVE 11312 S HOMEWOOD AVE 11312 S HOMEWOOD AVE 11312 S HOMEWOOD AVE 11314 S HOMEWOOD AVE 11324 S UNION AVE 755 W 118TH ST 344 W 116TH ST 10565 S WENTWORTH AVE 11804 S PEORIA ST 10229 S UNION AVE 216 W 107TH ST 10724 S EGGLESTON AVE 11626 S WENTWORTH AVE 152 W 119TH ST 11818 S PERRY AVE 244 W 111TH PL 10856 S WENTWORTH AVE 252 W 119TH ST 309 W 109TH ST 309 W 109TH ST 309 W 109TH ST 45 W 109TH PL 237 W 111TH PL 66 W 112TH ST 238 W 113TH ST 10717 S GLENROY AVE 121 W 103RD ST 140 W 103RD PL 1210 W 119TH ST 334 W 105TH ST 334 W 105TH ST 336 W 110TH PL | Owned by City | RS-3 PMD 10 PMD 10 PMD 10 RS-3 RS-3 RS-3 PMD 10 RS-3 RS-3 RS-3 C1-1 RS-3 RS-3 C1-1 RS-2 RS-3 RS-3 C1-1 RS-2 RS-3 RS-3 RS-3 RS-3 RS-3 RS-3 RS-3 RS-3 | 34 ROSELAND 34 WEST PULLMAN 34 WEST PULLMAN 34 WEST PULLMAN 34 ROSELAND 34 WEST PULLMAN 34 MEST PULLMAN 34 WEST PULLMAN 36 WEST PULLMAN 37 WEST PULLMAN 38 WEST PULLMAN 39 WEST PULLMAN 30 WEST PULLMAN 30 WEST PULLMAN 31 WEST PULLMAN 32 WEST PULLMAN 34 WEST PULLMAN 34 ROSELAND 35 ROSELAND 36 ROSELAND 37 ROSELAND 37 ROSELAND 38 ROSELAND 39 ROSELAND 39 ROSELAND 30 ROSELAND 31 ROSELAND 31 ROSELAND 32 ROSELAND 34 ROSELAND 34 ROSELAND 35 ROSELAND 36 ROSELAND 37 ROSELAND 37 ROSELAND 38 ROSELAND 39 ROSELAND 30 ROSELAND 31 ROSELAND 31 ROSELAND 32 ROSELAND 34 ROSELAND 34 ROSELAND 34 ROSELAND 34 ROSELAND 34 ROSELAND 35 ROSELAND 36 ROSELAND 36 ROSELAND 37 ROSELAND 37 ROSELAND 38 ROSELAND 38 ROSELAND 38 ROSELAND 38 ROSELAND 38 ROSELAND 38 ROSELAND | Partially Verified Unverified - | 7/14/2010 |
| 25-16-422-037-0000 25-29-209-045-0000 25-29-209-046-0000 25-29-209-047-0000 25-16-215-014-0000 25-28-102-017-0000 25-28-110-031-0000 25-29-200-016-0000 25-29-210-008-0000 25-19-222-006-0000 25-19-222-006-0000 25-21-327-002-0000 25-21-327-002-0000 25-21-327-002-0000 25-21-327-002-0000 25-20-421-017-0000 25-20-421-017-0000 25-16-213-023-0000 25-16-213-023-0000 25-16-217-074-0000 25-16-217-074-0000 25-16-217-074-0000 25-16-412-040-0000 25-16-412-040-0000 25-16-412-040-0000 25-16-412-040-0000 25-16-412-040-0000 25-16-412-040-0000 25-16-202-044-0000 25-16-202-044-0000 25-16-202-044-0000 25-16-202-044-0000 25-16-202-044-0000 25-16-202-044-0000 25-16-202-044-0000 25-16-202-044-0000 25-16-202-044-0000 25-16-202-044-0000 25-16-202-044-0000 25-16-202-044-0000 25-16-202-044-0000 25-16-202-044-0000 25-16-202-044-0000 25-16-202-044-0000 25-16-202-044-0000 25-16-202-044-0000 25-16-202-044-0000 25-16-202-044-0000 25-16-202-044-0000 25-16-202-044-0000 25-16-202-044-0000 25-16-202-044-0000 25-16-202-044-0000 25-16-202-044-0000 25-16-202-044-0000 25-16-202-044-0000 25-16-202-044-0000 25-16-202-044-0000 25-16-202-044-0000 25-16-202-044-0000 25-16-202-044-0000 25-16-202-044-0000 25-16-202-044-0000 25-16-202-044-0000 | 10948 S STATE ST 854 W 122ND ST 12126 S GREEN ST 12123 S PEORIA ST 10545 S PERRY AVE 11935 S UNION AVE 12022 S LOWE AVE 846 W 120TH ST 12712 S GREEN ST 10730 S PERRY AVE 11312 S HOMEWOOD AVE 11924 S UNION AVE 755 W 118TH ST 344 W 116TH ST 10565 S WENTWORTH AVE 11804 S PEORIA ST 808 W 119TH ST 10724 S EGGLESTON AVE 216 W 107TH ST 10724 S EGGLESTON AVE 11526 S WENTWORTH AVE 11818 S PERRY AVE 244 W 111TH PL 10856 S WENTWORTH AVE 122 W 119TH ST 11818 S PERRY AVE 244 W 111TH PL 10856 S WENTWORTH AVE 123 W 119TH ST 109TH ST 110TH SP 121 W 103RD ST 140 W 103RD PL 121 W 103RD ST 140 W 103RD PL 121 W 103RD ST 140 W 105TH ST 11008 S STATE ST 336 W 110TH PL 12139 S PEORIA ST | Owned by City | RS-3 PMD 10 PMD 10 PMD 10 RS-3 RS-3 RS-3 RS-3 PMD 10 RS-3 RS-3 C1-1 RS-3 RS-3 RS-3 RS-3 RS-3 RS-3 RS-3 RS-3 | 34 ROSELAND 34 WEST PULLMAN 34 WEST PULLMAN 34 WEST PULLMAN 36 ROSELAND 36 WEST PULLMAN 36 WEST PULLMAN 36 WEST PULLMAN 37 WEST PULLMAN 37 WEST PULLMAN 38 WEST PULLMAN 39 WEST PULLMAN 30 WEST PULLMAN 30 WEST PULLMAN 30 WEST PULLMAN 31 WEST PULLMAN 32 WEST PULLMAN 33 WEST PULLMAN 34 WEST PULLMAN 34 WEST PULLMAN 34 WEST PULLMAN 36 WEST PULLMAN 37 WEST PULLMAN 38 WEST PULLMAN 39 WEST PULLMAN 30 WEST PULLMAN 30 WEST PULLMAN 31 WEST PULLMAN 32 WEST PULLMAN 33 WEST PULLMAN 34 WEST PULLMAN 34 WEST PULLMAN 36 ROSELAND 37 ROSELAND 38 ROSELAND 39 ROSELAND 31 ROSELAND 34 ROSELAND 34 ROSELAND 34 ROSELAND 34 ROSELAND 34 ROSELAND 36 ROSELAND 37 ROSELAND 38 ROSELAND 39 ROSELAND 31 WEST PULLMAN 31 ROSELAND 32 ROSELAND 33 ROSELAND 34 ROSELAND 34 ROSELAND 34 ROSELAND 35 ROSELAND 36 ROSELAND 37 ROSELAND 38 ROSELAND 39 ROSELAND 30 ROSELAND 31 ROSELAND 31 ROSELAND 32 ROSELAND 34 ROSELAND 34 ROSELAND 34 ROSELAND 36 ROSELAND 36 ROSELAND 37 ROSELAND 38 ROSELAND 38 ROSELAND 38 ROSELAND 39 ROSELAND 30 ROSELAND 31 ROSELAND 31 ROSELAND 32 ROSELAND 34 ROSELAND 34 ROSELAND 34 ROSELAND 34 ROSELAND 34 ROSELAND 36 ROSELAND 36 ROSELAND 36 ROSELAND 37 ROSELAND 38 ROSELAND | Partially Verified Unverified - | 7/14/2010 |
| 25-16-422-037-0000 25-29-209-035-0000 25-29-209-046-0000 25-29-209-007-0000 25-16-215-014-0000 25-28-110-031-0000 25-28-110-031-0000 25-29-210-008-0000 25-19-212-006-0000 25-19-212-006-0000 25-28-101-038-0000 25-28-101-038-0000 25-21-327-002-0000 25-21-327-002-0000 25-21-327-002-0000 25-21-327-002-0000 25-21-327-002-0000 25-21-327-002-0000 25-21-327-002-0000 25-21-327-002-0000 25-21-327-002-0000 25-21-327-002-0000 25-21-327-002-0000 25-21-327-002-0000 25-21-411-029-0000 25-21-421-012-0000 25-21-426-038-0000 25-21-427-019-0000 25-21-201-023-0000 25-16-415-017-00000 25-16-415-017-00000 25-16-415-017-00000 25-16-415-017-00000 25-16-415-017-00000 25-16-415-017-00000 25-16-415-017-00000 25-16-415-017-00000 25-16-415-017-00000 25-16-210-040-0000 25-16-210-040-0000 25-16-210-040-0000 25-16-210-040-0000 25-16-423-0024-00000 25-16-423-0024-00000 25-16-423-0024-00000 25-16-423-0024-00000 25-16-423-0024-00000 25-16-423-0024-00000 25-16-423-0024-00000 25-29-29-09-001-00000 | 10948 S STATE ST 854 W 122ND ST 12125 S GREEN ST 12123 S PEORIA ST 10545 S PERRY AVE 11935 S UNION AVE 12022 S LOWE AVE 846 W 120TH ST 12121 S GREEN ST 10730 S PERRY AVE 11924 S UNION AVE 11924 S UNION AVE 11924 S UNION AVE 11924 S UNION AVE 152 S UNION AVE 1530 S WENTWORTH AVE 11804 S PEORIA ST 10730 S WENTWORTH AVE 11804 S PEORIA ST 10724 S EGGLESTON AVE 11626 S WENTWORTH AVE 11526 S WENTWORTH AVE 11526 S WENTWORTH AVE 11526 S WENTWORTH AVE 11526 S WENTWORTH AVE 1152 W 119TH ST 11818 S PERRY AVE 244 W 111TH PL 10856 S WENTWORTH AVE 252 W 119TH ST 10856 S WENTWORTH AVE 244 W 111TH PL 10856 S WENTWORTH AVE 124 W 111TH PL 10856 S WENTWORTH AVE 125 W 119TH ST 1098 S OF STATE ST 1098 W 109TH ST 1098 W 109TH ST 1098 S OF STATE ST 1008 W 119TH ST 10717 S GLENROY AVE 121 W 103RD ST 140 W 103RD PL 1210 W 119TH ST 1334 W 105TH ST 11008 S STATE ST 1336 W 110TH PL 12139 S PEORIA ST | Owned by City | RS-3 PMD 10 PMD 10 PMD 10 RS-3 RS-3 RS-3 PMD 10 RS-3 RS-3 RS-3 RS-3 C1-1 RS-3 RS-3 RS-3 RS-3 RS-3 RS-3 RS-3 RS-3 | 34 ROSELAND 34 WEST PULLMAN 34 WEST PULLMAN 34 WEST PULLMAN 34 NEST PULLMAN 34 WEST PULLMAN 34 WEST PULLMAN 34 WEST PULLMAN 35 WEST PULLMAN 36 WEST PULLMAN 36 WEST PULLMAN 37 WEST PULLMAN 37 WEST PULLMAN 38 WEST PULLMAN 39 WEST PULLMAN 30 WEST PULLMAN 30 WEST PULLMAN 30 WEST PULLMAN 31 WEST PULLMAN 32 WEST PULLMAN 33 WEST PULLMAN 34 WEST PULLMAN 36 WEST PULLMAN 37 WEST PULLMAN 38 WEST PULLMAN 39 WEST PULLMAN 30 WEST PULLMAN 30 WEST PULLMAN 31 WEST PULLMAN 31 WEST PULLMAN 32 WEST PULLMAN 33 WEST PULLMAN 34 WEST PULLMAN 36 WEST PULLMAN 37 WEST PULLMAN 38 WEST PULLMAN 39 WEST PULLMAN 39 WEST PULLMAN 30 WEST PULLMAN 31 WEST PULLMAN 32 WEST PULLMAN 34 WEST PULLMAN 35 WEST PULLMAN 36 WEST PULLMAN 37 WEST PULLMAN 37 WEST PULLMAN 38 WEST PULLMAN 39 WEST PULLMAN 30 WEST PULLMAN 31 WEST PULLMAN 32 WEST PULLMAN 33 WEST PULLMAN 34 WEST PULLMAN 36 WEST PULLMAN 37 WEST PULLMAN 37 WEST PULLMAN 38 WEST PULLMAN 39 WEST PULLMAN 30 WEST PULLMAN | Partially Verified Unverified - | 7/14/2010 |
| 25-16-422-037-0000 25-29-209-035-0000 25-29-209-046-0000 25-29-209-007-0000 25-16-215-014-0000 25-28-110-031-0000 25-28-110-031-0000 25-29-210-008-0000 25-16-404-029-0000 25-18-110-028-0000 25-21-327-002-0000 25-21-327-002-0000 25-21-327-002-0000 25-21-327-002-0000 25-21-401-028-0000 25-21-401-028-0000 25-21-401-00000 25-21-401-00000 25-21-401-00000 25-21-401-00000 25-21-411-029-0000 25-21-411-029-0000 25-21-426-038-0000 25-21-426-038-0000 25-21-426-038-0000 25-21-426-038-0000 25-21-426-038-0000 25-21-210-028-0000 25-21-210-028-0000 25-21-210-028-0000 25-21-210-028-0000 25-21-210-028-0000 25-21-210-028-0000 25-21-239-028-08-0000 25-21-239-028-08-0000 25-21-239-028-08-0000 25-21-238-08-0000 25-21-238-08-0000 25-21-238-08-0000 25-21-238-08-0000 25-21-238-08-0000 25-21-238-08-0000 25-21-238-08-0000 25-21-238-08-0000 25-21-238-08-0000 25-28-238-447-0000 25-29-299-048-0000 25-29-299-048-00000 25-28-211-10-06-00000 | 10948 S STATE ST 854 W 122ND ST 12125 S GREEN ST 12123 S PEORIA ST 10545 S PERRY AVE 11935 S UNION AVE 12022 S LOWE AVE 846 W 120TH ST 10730 S PERRY AVE 11312 S HOMEWOOD AVE 11312 S HOMEWOOD AVE 11312 S HOMEWOOD AVE 11314 S HOMEWOOD AVE 11324 S UNION AVE 755 W 118TH ST 344 W 116TH ST 10565 S WENTWORTH AVE 11804 S PEORIA ST 10229 S UNION AVE 216 W 107TH ST 10724 S EGGLESTON AVE 11626 S WENTWORTH AVE 152 W 119TH ST 11818 S PERRY AVE 244 W 111TH PL 10856 S WENTWORTH AVE 252 W 119TH ST 309 W 109TH ST 309 W 109TH ST 45 W 109TH PL 213 W 111TH PL 66 W 112TH ST 238 W 113TH ST 10717 S GLENROY AVE 121 W 103RD ST 140 W 103RD PL 121 W 103RD ST 140 W 103RD PL 121 W 119TH ST 1334 W 105TH ST 1336 W 110TH PL 12139 S PEORIA ST 12017 S IOWE AVE | Owned by City | RS-3 PMD 10 PMD 10 PMD 10 RS-3 RS-3 RS-3 PMD 10 RS-3 RS-3 RS-3 C1-1 RS-3 RS-3 C1-1 RS-2 RS-2 RS-2 RS-2 RS-3 B1-1 RS-3 RS-3 RS-3 RS-3 RS-3 RS-3 RS-3 RS-3 | 34 ROSELAND 34 WEST PULLMAN 35 WEST PULLMAN 36 WEST PULLMAN 37 WEST PULLMAN 38 WEST PULLMAN 39 WEST PULLMAN 39 WEST PULLMAN 30 WEST PULLMAN 30 WEST PULLMAN 31 WEST PULLMAN 32 WEST PULLMAN 33 WEST PULLMAN 34 WEST PULLMAN 34 WEST PULLMAN 36 WEST PULLMAN 37 WEST PULLMAN 38 WEST PULLMAN 39 WEST PULLMAN 30 WEST PULLMAN 31 WEST PULLMAN 32 WEST PULLMAN 33 WEST PULLMAN 34 WEST PULLMAN 34 WEST PULLMAN 35 WEST PULLMAN 36 WEST PULLMAN 37 WEST PULLMAN 38 ROSELAND 39 WEST PULLMAN 39 WEST PULLMAN 30 WEST PULLMAN 31 WEST PULLMAN 32 WEST PULLMAN 33 WEST PULLMAN 34 WEST PULLMAN 35 WEST PULLMAN 36 WEST PULLMAN 37 WEST PULLMAN 38 WEST PULLMAN 39 WEST PULLMAN 39 WEST PULLMAN 30 WEST PULLMAN 30 WEST PULLMAN 31 WEST PULLMAN 32 WEST PULLMAN 33 WEST PULLMAN 34 WEST PULLMAN 34 WEST PULLMAN 35 WEST PULLMAN 36 WEST PULLMAN 36 WEST PULLMAN 37 WEST PULLMAN 38 WEST PULLMAN | Partially Verified Unverified - | 7/14/2010 |
| 25-16-422-037-0000 25-29-209-046-0000 25-29-209-046-0000 25-29-209-007-0000 25-16-215-014-0000 25-28-102-017-0000 25-28-110-031-0000 25-29-200-016-0000 25-29-210-008-0000 25-19-222-006-0000 25-19-222-006-0000 25-21-327-002-0000 25-21-327-002-0000 25-21-327-002-0000 25-21-327-002-0000 25-21-327-002-0000 25-16-213-023-0000 25-16-213-023-0000 25-16-217-074-0000 25-16-217-074-0000 25-16-217-074-0000 25-16-412-040-0000 25-16-412-040-0000 25-16-412-040-0000 25-16-412-040-0000 25-16-412-040-0000 25-16-412-040-0000 25-16-202-044-0000 25-16-202-044-0000 25-16-202-044-0000 25-16-202-044-0000 25-16-202-044-0000 25-16-202-044-0000 25-16-202-044-0000 25-16-202-044-0000 25-16-202-044-0000 25-16-202-044-0000 25-16-202-044-0000 25-16-202-044-0000 25-16-202-044-0000 25-16-202-044-0000 25-16-202-044-0000 25-16-202-044-0000 25-16-202-044-0000 25-16-202-044-0000 25-16-202-044-0000 25-16-202-044-0000 25-16-202-044-0000 25-16-202-044-0000 25-16-202-044-0000 25-16-202-044-0000 25-16-202-044-0000 25-16-202-044-0000 25-16-202-044-0000 25-16-202-044-0000 25-16-202-044-0000 25-16-202-044-0000 25-16-202-044-0000 25-16-202-044-0000 25-16-202-044-0000 25-16-202-044-0000 25-16-202-044-0000 25-16-202-044-0000 25-16-202-044-0000 | 10948 S STATE ST 854 W 122ND ST 12126 S GREEN ST 12123 S PEORIA ST 10545 S PERRY AVE 11935 S UNION AVE 12022 S LOWE AVE 846 W 120TH ST 12712 S GREEN ST 10730 S PERRY AVE 11312 S HOMEWOOD AVE 11924 S UNION AVE 755 W 118TH ST 344 W 116TH ST 10565 S WENTWORTH AVE 11804 S PEORIA ST 808 W 119TH ST 10724 S EGGLESTON AVE 216 W 107TH ST 10724 S EGGLESTON AVE 11526 S WENTWORTH AVE 11818 S PERRY AVE 244 W 111TH PL 10856 S WENTWORTH AVE 122 W 119TH ST 11818 S PERRY AVE 244 W 111TH PL 10856 S WENTWORTH AVE 122 W 109TH ST 309 W 109TH ST 309 W 109TH ST 109TH ST 10717 S GLENROY AVE 121 W 103RD ST 140 W 103RD PL 1210 W 119TH ST 11085 S STATE ST 336 W 110TH ST 11085 S STATE ST 336 W 110TH PL 12139 S PEORIA ST 12101 S PEORIA ST | Owned by City - | RS-3 PMD 10 PMD 10 PMD 10 RS-3 RS-3 RS-3 RS-3 PMD 10 PMD 10 RS-3 RS-3 RS-3 C1-1 RS-3 RS-3 RS-3 RS-3 RS-3 RS-3 RS-3 RS-3 | 34 ROSELAND 34 WEST PULLMAN 34 WEST PULLMAN 34 WEST PULLMAN 36 ROSELAND 36 WEST PULLMAN 36 WEST PULLMAN 37 WEST PULLMAN 38 WEST PULLMAN 39 WEST PULLMAN 30 WEST PULLMAN 30 WEST PULLMAN 31 WEST PULLMAN 32 WEST PULLMAN 33 WEST PULLMAN 34 WEST PULLMAN 36 WEST PULLMAN 37 WEST PULLMAN 38 WEST PULLMAN 39 WEST PULLMAN 30 WEST PULLMAN 30 WEST PULLMAN 31 WEST PULLMAN 32 WEST PULLMAN 33 WEST PULLMAN 34 WEST PULLMAN 34 WEST PULLMAN 36 ROSELAND 37 ROSELAND 38 ROSELAND 39 ROSELAND 31 ROSELAND 34 ROSELAND 34 ROSELAND 35 ROSELAND 36 ROSELAND 37 ROSELAND 38 ROSELAND 39 ROSELAND 31 ROSELAND 31 ROSELAND 32 ROSELAND 33 ROSELAND 34 ROSELAND 34 ROSELAND 35 ROSELAND 36 ROSELAND 37 ROSELAND 38 ROSELAND 39 ROSELAND 31 ROSELAND 31 ROSELAND 32 ROSELAND 33 ROSELAND 34 ROSELAND 34 ROSELAND 35 ROSELAND 36 ROSELAND 37 ROSELAND 38 ROSELAND 38 ROSELAND 39 ROSELAND 30 ROSELAND 30 ROSELAND 31 ROSELAND 32 ROSELAND 34 ROSELAND 34 ROSELAND 35 ROSELAND 36 ROSELAND 37 ROSELAND 38 ROSELAND 38 ROSELAND 39 ROSELAND 30 ROSELAND 30 ROSELAND 31 ROSELAND 31 ROSELAND 32 ROSELAND 34 ROSELAND 34 ROSELAND 34 ROSELAND 34 ROSELAND 34 ROSELAND 34 ROSELAND | Partially Verified Unverified - | 7/14/2010 |
| 25-16-422-037-0000 25-29-209-035-0000 25-29-209-046-0000 25-29-209-007-0000 25-16-215-014-0000 25-28-102-017-0000 25-28-110-031-0000 25-29-210-008-0000 25-19-212-006-0000 25-19-212-006-0000 25-28-101-038-0000 25-28-101-038-0000 25-21-327-002-0000 25-21-327-002-0000 25-21-327-002-0000 25-21-327-002-0000 25-21-327-002-0000 25-21-327-002-0000 25-21-327-002-0000 25-21-327-002-0000 25-21-327-002-0000 25-21-327-002-0000 25-21-327-002-0000 25-21-411-029-0000 25-21-411-029-0000 25-21-426-038-0000 25-21-427-019-0000 25-21-428-038-0000 25-21-428-038-0000 25-21-2101-023-0000 25-21-2101-023-0000 25-21-2101-023-0000 25-21-2101-023-0000 25-21-2101-023-0000 25-21-2101-023-0000 25-21-2101-023-0000 25-21-2101-023-0000 25-21-2101-023-0000 25-21-2101-023-0000 25-21-2101-023-0000 25-21-2101-023-0000 25-21-2101-023-0000 25-21-2101-023-0000 25-21-2101-023-0000 25-21-2101-023-0000 25-21-2101-023-0000 25-21-2101-023-0000 25-21-2101-023-0000 25-21-2101-023-0000 25-21-2101-023-0000 25-21-2101-023-0000 25-21-2101-023-0000 25-21-2101-00000 25-21-2101-00000 25-21-2101-00000 25-21-2101-00000 25-21-210-00000 25-21-210-00000 25-21-210-00000 25-21-210-00000 25-21-210-000000 25-21-210-000000000000000000000000000000 | 10948 S STATE ST 854 W 122ND ST 12125 S GREEN ST 12123 S PEORIA ST 10545 S PERRY AVE 11935 S UNION AVE 12022 S LOWE AVE 846 W 120TH ST 12121 S GREEN ST 10730 S PERRY AVE 11924 S UNION AVE 11924 S UNION AVE 11924 S UNION AVE 755 W 118TH ST 344 W 116TH ST 10565 S WENTWORTH AVE 11804 S PEORIA ST 10229 S UNION AVE 216 W 107TH ST 10229 S UNION AVE 216 W 107TH ST 10236 S WENTWORTH AVE 11526 S WENTWORTH AVE 11520 S UNION AVE 214 W 119TH ST 11818 S PERRY AVE 244 W 111TH PL 10856 S WENTWORTH AVE 244 W 111TH PL 10856 S WENTWORTH AVE 237 W 111TH PL 237 W 112TH ST 238 W 113TH ST 10717 S GLENROY AVE 121 W 103RD ST 140 W 103RD PL 1210 W 119TH ST 334 W 105TH ST 334 W 105TH ST 336 W 110TH PL 12139 S PEORIA ST 12011 S PEORI | Owned by City | RS-3 PMD 10 PMD 10 PMD 10 RS-3 RS-3 RS-3 PMD 10 RS-3 RS-3 RS-3 RS-3 C1-1 RS-3 RS-3 RS-3 C1-1 RS-2 RS-2 RS-3 RS-3 RS-3 RS-3 RS-3 RS-3 RS-3 RS-3 | 34 ROSELAND 34 WEST PULLMAN 34 WEST PULLMAN 34 WEST PULLMAN 34 NEST PULLMAN 34 WEST PULLMAN 34 WEST PULLMAN 34 WEST PULLMAN 35 WEST PULLMAN 36 WEST PULLMAN 36 WEST PULLMAN 37 WEST PULLMAN 37 WEST PULLMAN 38 WEST PULLMAN 39 WEST PULLMAN 30 WEST PULLMAN 30 WEST PULLMAN 30 WEST PULLMAN 31 WEST PULLMAN 32 WEST PULLMAN 33 WEST PULLMAN 34 WEST PULLMAN 34 WEST PULLMAN 36 WEST PULLMAN 37 WEST PULLMAN 38 WEST PULLMAN 39 WEST PULLMAN 30 WEST PULLMAN 31 WEST PULLMAN 31 WEST PULLMAN 32 WEST PULLMAN 33 WEST PULLMAN 34 WEST PULLMAN 36 WEST PULLMAN 37 WEST PULLMAN 38 WEST PULLMAN 39 WEST PULLMAN 39 WEST PULLMAN 30 WEST PULLMAN 31 WEST PULLMAN 32 WEST PULLMAN 33 WEST PULLMAN 34 WEST PULLMAN 34 WEST PULLMAN 35 WEST PULLMAN 36 WEST PULLMAN 37 WEST PULLMAN 38 WEST PULLMAN 39 WEST PULLMAN 39 WEST PULLMAN 30 WEST PULLMAN 30 WEST PULLMAN 31 WEST PULLMAN 32 WEST PULLMAN 33 WEST PULLMAN 34 WEST PULLMAN 34 WEST PULLMAN 35 WEST PULLMAN 36 WEST PULLMAN 36 WEST PULLMAN 37 WEST PULLMAN 37 WEST PULLMAN 38 WEST PULLMAN 39 WEST PULLMAN 30 WEST PULLMAN 30 WEST PULLMAN 31 WEST PULLMAN 32 WEST PULLMAN 34 WEST PULLMAN 35 WEST PULLMAN 36 WEST PULLMAN 37 WEST PULLMAN 38 WEST PULLMAN 39 WEST PULLMAN 30 WEST PULLMAN 30 WEST PULLMAN 31 WEST PULLMAN 31 WEST PULLMAN 32 WEST PULLMAN 33 WEST PULLMAN 34 WEST PULLMAN 36 WEST PULLMAN 37 WEST PULLMAN 38 WEST PULLMAN 39 WEST PULLMAN 30 WEST PULLMAN 30 WEST PULLMAN 31 WEST PULLMAN 31 WEST PULLMAN 32 WEST PULLMAN 34 WEST PULLMAN 34 WEST PULLMAN 35 WEST PULLMAN 36 WEST PULLMAN 37 WEST PULLMAN 37 WEST PULLMAN 38 WEST PULLMAN 39 WEST PULLMAN 30 WEST PULLMAN 30 WEST PULLMAN 31 WEST PULLMAN 31 WEST PULLMAN 31 WEST PULLMAN 32 WEST PULLMAN 34 WEST PULLMAN | Partially Verified Unverified - | 7/14/2010 |
| 25-16-422-037-0000 25-29-209-045-0000 25-29-209-046-0000 25-29-209-007-0000 25-16-215-014-0000 25-28-110-031-0000 25-28-110-031-0000 25-29-210-008-0000 25-16-404-029-0000 25-16-404-029-0000 25-21-327-002-0000 25-21-327-002-0000 25-21-327-002-0000 25-21-327-002-0000 25-21-327-002-0000 25-21-327-002-0000 25-21-327-002-0000 25-21-327-002-0000 25-21-3023-0000 25-21-3023-0000 25-21-410-035-0000 25-21-410-030-0000 25-21-426-038-0000 25-21-426-038-0000 25-21-426-038-0000 25-21-426-038-0000 25-21-426-038-0000 25-21-217-028-0000 25-21-218-028-0000 25-21-218-028-0000 25-16-412-040-00000 25-16-412-040-00000 25-16-412-040-00000 25-16-202-044-00000 25-16-202-044-00000 25-16-202-044-00000 25-16-202-044-00000 25-16-202-044-00000 25-16-202-044-00000 25-16-202-044-00000 25-16-202-044-00000 25-16-202-044-00000 25-16-202-044-00000 25-16-202-044-00000 25-16-202-044-00000 25-16-202-044-00000 25-16-202-044-00000 25-16-202-044-00000 25-16-202-044-00000 25-16-202-044-00000 25-16-210-045-00000 25-16-210-045-00000 25-16-210-045-00000 25-16-210-045-00000 25-16-210-045-00000 25-16-210-045-00000 25-16-210-045-00000 25-16-210-045-00000 25-16-210-045-00000 25-16-210-045-00000 25-16-210-045-00000 25-16-210-045-00000 25-16-210-045-00000 25-16-210-045-00000 25-16-210-045-00000 25-16-210-045-00000 25-16-210-045-00000 25-16-210-045-00000 25-16-210-045-00000 25-16-210-045-00000 25-16-210-045-00000 25-16-210-045-00000 25-16-210-045-00000 25-16-210-045-00000 25-16-210-045-00000 25-16-210-045-00000 25-16-210-045-00000 25-16-210-045-00000 25-16-210-045-00000 25-16-210-045-00000 25-16-210-045-00000 25-16-210-045-00000 25-16-210-045-00000 25-16-210-045-00000 25-16-210-045-00000 25-16-210-045-00000 25-16-210-045-00000 25-16-210-045-00000 25-16-210-045-00000 25-16-210-045-00000 25-16-210-045-00000 25-16-220-045-00000 25-16-220-045-00000 25-16-220-045-00000 25-16-220000000000000000000000000000000000 | 10948 S STATE ST 854 W 122ND ST 12156 S GREEN ST 12123 S PEORIA ST 10545 S PERRY AVE 11935 S UNION AVE 12022 S LOWE AVE 846 W 120TH ST 10730 S PERRY AVE 11312 S HOMEWOOD AVE 11924 S UNION AVE 755 W 118TH ST 144 W 116TH ST 10565 S WENTWORTH AVE 11804 S PEORIA ST 1029 S UNION AVE 216 W 107TH ST 10724 S EGGLESTON AVE 11626 S WENTWORTH AVE 11818 S PERRY AVE 244 W 111TH PL 10856 S WENTWORTH AVE 152 W 119TH ST 1029 S UNION AVE 252 W 119TH ST 10724 S EGGLESTON AVE 1626 S WENTWORTH AVE 152 W 119TH ST 10818 S PERRY AVE 244 W 111TH PL 10856 S WENTWORTH AVE 20 W 109TH ST 309 W 109TH ST 309 W 109TH ST 10717 S GLENROY AVE 121 W 103RD PL 121 W 113TH ST 134 W 113TH ST 130717 S GLENROY AVE 121 W 103RD D PL 1210 W 119TH ST 1334 W 105TH ST 136 W 110TH PL 12139 S PEORIA ST 12017 S LOWE AVE 439 W 111TH ST 140 W 107H PL 19961 S CHARLES ST | Owned by City | RS-3 PMD 10 PMD 10 PMD 10 RS-3 RS-3 RS-3 PMD 10 RS-3 RS-3 RS-3 C1-1 RS-3 RS-3 C1-1 RS-2 RS-2 RS-2 RS-2 RS-2 RS-3 B1-1 RS-3 RS-3 RS-3 RS-3 RS-3 RS-3 RS-3 RS-3 | 34 ROSELAND 34 WEST PULLMAN 35 WEST PULLMAN 36 WEST PULLMAN 37 WEST PULLMAN 37 WEST PULLMAN 38 WEST PULLMAN 39 WEST PULLMAN 30 WEST PULLMAN 30 WEST PULLMAN 31 WEST PULLMAN 32 WEST PULLMAN 33 WEST PULLMAN 34 WEST PULLMAN 34 WEST PULLMAN 36 WEST PULLMAN 37 WEST PULLMAN 38 WEST PULLMAN 39 WEST PULLMAN 30 WEST PULLMAN 31 WEST PULLMAN 32 WEST PULLMAN 33 WEST PULLMAN 34 WEST PULLMAN 34 WEST PULLMAN 35 WEST PULLMAN 36 WEST PULLMAN 37 WEST PULLMAN 38 ROSELAND 39 ROSELAND 30 ROSELAND 31 ROSELAND 32 ROSELAND 34 ROSELAND 34 ROSELAND 34 ROSELAND 35 ROSELAND 36 ROSELAND 37 WEST PULLMAN 37 WEST PULLMAN 38 ROSELAND 39 WEST PULLMAN 39 WEST PULLMAN 30 WEST PULLMAN 30 WEST PULLMAN 31 WEST PULLMAN 32 WEST PULLMAN 33 ROSELAND 34 WEST PULLMAN 34 WEST PULLMAN 35 ROSELAND 36 ROSELAND 37 WEST PULLMAN 38 ROSELAND 39 WEST PULLMAN 39 WEST PULLMAN 30 WEST PULLMAN 30 WEST PULLMAN 31 WEST PULLMAN 32 WEST PULLMAN 33 WEST PULLMAN 34 WEST PULLMAN 35 ROSELAND 36 ROSELAND 37 WEST PULLMAN 37 ROSELAND 38 ROSELAND 39 ROSELAND 30 ROSELAND 30 ROSELAND 31 ROSELAND 31 ROSELAND 32 ROSELAND 33 ROSELAND 34 ROSELAND 34 ROSELAND | Partially Verified Unverified - | 7/14/2010 |
| 25-16-422-037-0000 25-29-209-035-0000 25-29-209-046-0000 25-29-209-007-0000 25-16-215-014-0000 25-28-102-017-0000 25-28-110-031-0000 25-29-210-008-0000 25-19-212-006-0000 25-19-212-006-0000 25-28-101-038-0000 25-28-101-038-0000 25-21-327-002-0000 25-21-327-002-0000 25-21-327-002-0000 25-21-327-002-0000 25-21-327-002-0000 25-21-327-002-0000 25-21-327-002-0000 25-21-327-002-0000 25-21-327-002-0000 25-21-327-002-0000 25-21-327-002-0000 25-21-411-029-0000 25-21-411-029-0000 25-21-426-038-0000 25-21-427-019-0000 25-21-428-038-0000 25-21-428-038-0000 25-21-2101-023-0000 25-21-2101-023-0000 25-21-2101-023-0000 25-21-2101-023-0000 25-21-2101-023-0000 25-21-2101-023-0000 25-21-2101-023-0000 25-21-2101-023-0000 25-21-2101-023-0000 25-21-2101-023-0000 25-21-2101-023-0000 25-21-2101-023-0000 25-21-2101-023-0000 25-21-2101-023-0000 25-21-2101-023-0000 25-21-2101-023-0000 25-21-2101-023-0000 25-21-2101-023-0000 25-21-2101-023-0000 25-21-2101-023-0000 25-21-2101-023-0000 25-21-2101-023-0000 25-21-2101-023-0000 25-21-2101-00000 25-21-2101-00000 25-21-2101-00000 25-21-2101-00000 25-21-210-00000 25-21-210-00000 25-21-210-00000 25-21-210-00000 25-21-210-000000 25-21-210-000000000000000000000000000000 | 10948 S STATE ST 854 W 122ND ST 12125 S GREEN ST 12123 S PEORIA ST 10545 S PERRY AVE 11935 S UNION AVE 12022 S LOWE AVE 846 W 120TH ST 12121 S GREEN ST 10730 S PERRY AVE 11924 S UNION AVE 11924 S UNION AVE 11924 S UNION AVE 755 W 118TH ST 344 W 116TH ST 10565 S WENTWORTH AVE 11804 S PEORIA ST 10229 S UNION AVE 216 W 107TH ST 10229 S UNION AVE 216 W 107TH ST 10236 S WENTWORTH AVE 11526 S WENTWORTH AVE 11520 S UNION AVE 214 W 119TH ST 11818 S PERRY AVE 244 W 111TH PL 10856 S WENTWORTH AVE 244 W 111TH PL 10856 S WENTWORTH AVE 237 W 111TH PL 237 W 112TH ST 238 W 113TH ST 10717 S GLENROY AVE 121 W 103RD ST 140 W 103RD PL 1210 W 119TH ST 334 W 105TH ST 334 W 105TH ST 336 W 110TH PL 12139 S PEORIA ST 12011 S PEORI | Owned by City | RS-3 PMD 10 PMD 10 PMD 10 RS-3 RS-3 RS-3 PMD 10 RS-3 RS-3 RS-3 RS-3 C1-1 RS-3 RS-3 RS-3 C1-1 RS-2 RS-2 RS-3 RS-3 RS-3 RS-3 RS-3 RS-3 RS-3 RS-3 | 34 ROSELAND 34 WEST PULLMAN 34 WEST PULLMAN 34 WEST PULLMAN 34 NEST PULLMAN 34 WEST PULLMAN 34 WEST PULLMAN 34 WEST PULLMAN 35 WEST PULLMAN 36 WEST PULLMAN 36 WEST PULLMAN 37 WEST PULLMAN 37 WEST PULLMAN 38 WEST PULLMAN 39 WEST PULLMAN 30 WEST PULLMAN 30 WEST PULLMAN 30 WEST PULLMAN 31 WEST PULLMAN 32 WEST PULLMAN 33 WEST PULLMAN 34 WEST PULLMAN 34 WEST PULLMAN 36 WEST PULLMAN 37 WEST PULLMAN 38 WEST PULLMAN 39 WEST PULLMAN 30 WEST PULLMAN 31 WEST PULLMAN 31 WEST PULLMAN 32 WEST PULLMAN 33 WEST PULLMAN 34 WEST PULLMAN 36 WEST PULLMAN 37 WEST PULLMAN 38 WEST PULLMAN 39 WEST PULLMAN 39 WEST PULLMAN 30 WEST PULLMAN 31 WEST PULLMAN 32 WEST PULLMAN 33 WEST PULLMAN 34 WEST PULLMAN 34 WEST PULLMAN 35 WEST PULLMAN 36 WEST PULLMAN 37 WEST PULLMAN 38 WEST PULLMAN 39 WEST PULLMAN 39 WEST PULLMAN 30 WEST PULLMAN 30 WEST PULLMAN 31 WEST PULLMAN 32 WEST PULLMAN 33 WEST PULLMAN 34 WEST PULLMAN 34 WEST PULLMAN 35 WEST PULLMAN 36 WEST PULLMAN 36 WEST PULLMAN 37 WEST PULLMAN 37 WEST PULLMAN 38 WEST PULLMAN 39 WEST PULLMAN 30 WEST PULLMAN 30 WEST PULLMAN 31 WEST PULLMAN 32 WEST PULLMAN 34 WEST PULLMAN 35 WEST PULLMAN 36 WEST PULLMAN 37 WEST PULLMAN 38 WEST PULLMAN 39 WEST PULLMAN 30 WEST PULLMAN 30 WEST PULLMAN 31 WEST PULLMAN 31 WEST PULLMAN 32 WEST PULLMAN 33 WEST PULLMAN 34 WEST PULLMAN 36 WEST PULLMAN 37 WEST PULLMAN 38 WEST PULLMAN 39 WEST PULLMAN 30 WEST PULLMAN 30 WEST PULLMAN 31 WEST PULLMAN 31 WEST PULLMAN 32 WEST PULLMAN 34 WEST PULLMAN 34 WEST PULLMAN 35 WEST PULLMAN 36 WEST PULLMAN 37 WEST PULLMAN 37 WEST PULLMAN 38 WEST PULLMAN 39 WEST PULLMAN 30 WEST PULLMAN 30 WEST PULLMAN 31 WEST PULLMAN 31 WEST PULLMAN 31 WEST PULLMAN 32 WEST PULLMAN 34 WEST PULLMAN | Partially Verified Unverified - | 7/14/2010 |

| 25-19-204-006-0000 | 11118 S ASHLAND AVE | Owned by City - | RS-3 | 34 MORGAN PARK | Partially Verified | 10/29/1970 - |
|------------------------------------------|----------------------------------------------|------------------------------------|----------------|------------------------------------|--------------------------------------|--------------|
| 25-19-410-039-0000 | 11747 S VINCENNES AVE | Owned by City - | RS-2 | 34 MORGAN PARK | Verified | 8/8/2006 - |
| 25-28-101-016-0000 | 11927 S EMERALD AVE | Owned by City - Owned by City - | RS-3 | 34 WEST PULLMAN | Unverified - | - |
| 25-28-103-003-0000 25-28-103-006-0000 | 619 W 119TH ST 611 W 119TH ST | Owned by City - Owned by City - | B1-1 B1-1 | 34 WEST PULLMAN 34 WEST PULLMAN | Unverified - Unverified - | - |
| 25-28-103-043-0000 | 602 W 120TH ST | Owned by City - | RT-4 | 34 WEST PULLMAN | Unverified - | - |
| 25-28-101-042-0000 | 11906 S UNION AVE | Owned by City - | C1-1 | 34 WEST PULLMAN | Unverified - | _ |
| 25-28-105-004-0000 | 517 W 119TH ST | Owned by City - | B1-1 | 34 WEST PULLMAN | Unverified - | - |
| 25-28-107-029-0000 | 11958 S STEWART AVE | Owned by City - | RS-3 | 34 WEST PULLMAN | Unverified - | - |
| 25-28-110-003-0000 | 649 W 120TH ST | Owned by City - | RT-4 | 34 WEST PULLMAN | Unverified - | - |
| 25-29-201-001-0000 | 953 W 119TH ST | Owned by City - | PMD 10 | 34 WEST PULLMAN | Unverified - | - |
| 25-28-112-005-0000 | 12011 S WALLACE ST | Owned by City - | RS-3 | 34 WEST PULLMAN | Unverified - | - |
| 25-28-125-022-0000 | 12222 S UNION AVE | Owned by City - | RS-3 | 34 WEST PULLMAN | Unverified - | - |
| 25-28-304-015-0000 | 12327 S WALLACE ST | Owned by City - | RS-3 | 34 WEST PULLMAN | Unverified - | - |
| 25-16-213-022-0000 | 10561 S WENTWORTH AVE | Owned by City - | RS-3 | 34 ROSELAND | Unverified - | - |
| 25-21-402-009-0000 | 11517 S PRINCETON AVE | Owned by City - | RS-3 | 34 WEST PULLMAN | Unverified - | - |
| 25-21-404-055-0000 | 144 W 116TH ST | Owned by City - | RS-3 | 34 WEST PULLMAN | Unverified - | - |
| 25-21-407-027-0000 | 18 W 116TH ST | Owned by City - | RS-3 | 34 WEST PULLMAN | Unverified - | - |
| 25-16-217-019-0000 | 309 W 106TH PL | Owned by City - | RS-2 | 34 ROSELAND | Unverified - | - |
| 25-16-217-082-0000 | 10654 S WENTWORTH AVE | Owned by City - | B1-1 | 34 ROSELAND | Unverified - | - |
| 25-16-306-032-0000 25-21-107-026-0000 | 10744 S EGGLESTON AVE 11116 S STEWART AVE | Owned by City - | RS-2 RS-3 | 34 ROSELAND 34 ROSELAND | Unverified - Unverified - | - |
| 25-21-424-008-0000 | 11815 S PRINCETON AVE | Owned by City - Owned by City - | RS-3 | 34 WEST PULLMAN | Unverified - | |
| 25-21-201-003-0000 | 247 W 111TH ST | Owned by City - | RS-3 | 34 ROSELAND | Unverified - | _ |
| 25-16-412-037-0000 | 10848 S WENTWORTH AVE | Owned by City - | RS-3 | 34 ROSELAND | Unverified - | _ |
| 25-21-206-026-0000 | 104 W 112TH ST | Owned by City - | RS-3 | 34 ROSELAND | Unverified - | _ |
| 25-21-217-024-0000 | 306 W 114TH ST | Owned by City - | RS-3 | 34 ROSELAND | Unverified - | - |
| 25-17-309-012-0000 | 10826 S BISHOP ST | Owned by City - | RS-3 | 34 MORGAN PARK | Unverified - | - |
| 25-16-128-023-0000 | 10632 S EGGLESTON AVE | Owned by City - | RS-2 | 34 ROSELAND | Unverified - | - |
| 25-16-202-051-0000 | 116 W 103RD PL | Owned by City - | RS-3 | 34 ROSELAND | Unverified - | - |
| 25-21-229-052-0000 | 67 W 114TH ST | Owned by City - | RS-3 | 34 ROSELAND | Unverified - | - |
| 25-16-206-019-0000 | 249 W 104TH ST | Owned by City - | RS-3 | 34 ROSELAND | Unverified - | - |
| 25-16-206-026-0000 | 229 W 104TH ST | Owned by City - | RS-3 | 34 ROSELAND | Unverified - | - |
| 25-16-206-056-0000 | 236 W 104TH PL | Owned by City - | RS-2 | 34 ROSELAND | Unverified - | - |
| 25-16-211-043-0000 | 306 W 106TH ST | Owned by City - | RS-2 | 34 ROSELAND | Verified | 1/25/1996 - |
| 25-16-329-009-0000 | 11037 S EGGLESTON AVE | Owned by City | M1-1 | 34 ROSELAND | Unverified - | - |
| 25-29-209-044-0000 | 12150 S GREEN ST | Owned by City - | PMD 10 | 34 WEST PULLMAN 34 WEST PULLMAN | Unverified - | - |
| 25-29-209-004-0000 25-21-320-001-0000 | 12113 S PEORIA ST | Owned by City - | PMD 10 RS-2 | 34 WEST PULLMAN | Unverified - Verified | 4/1/2002 - |
| 25-28-113-003-0000 | 11741 S HALSTED ST 517 W 120TH ST | Owned by City - Owned by City - | RT-4 | 34 WEST PULLMAN | Verified | 4/23/2002 - |
| 25-29-209-033-0000 | 12144 S GREEN ST | Owned by City - | PMD 10 | 34 WEST PULLMAN | Unverified - | 4/23/2002 |
| 25-20-127-030-0000 | 1442 W 115TH ST | Owned by City - | RS-2 | 34 MORGAN PARK | Verified | 8/7/2002 - |
| 25-28-103-009-0000 | 601 W 119TH ST | Owned by City - | B1-1 | 34 WEST PULLMAN | Unverified - | -,,, |
| 25-29-106-023-0000 | 12155 S ASHLAND AVE | Owned by City - | RS-2 | 34 WEST PULLMAN | Unverified - | - |
| 25-28-109-011-0000 | 719 W 120TH ST | Owned by City - | RS-3 | 34 WEST PULLMAN | Unverified - | - |
| 25-28-110-032-0000 | 12026 S LOWE AVE | Owned by City - | RS-3 | 34 WEST PULLMAN | Unverified - | - |
| 25-29-201-021-0000 | 11953 S PEORIA ST | Owned by City - | PMD 10 | 34 WEST PULLMAN | Unverified - | - |
| 25-29-210-006-0000 | 12115 S GREEN ST | Owned by City - | PMD 10 | 34 WEST PULLMAN | Unverified - | - |
| 25-16-206-037-0000 | 328 W 104TH PL | Owned by City - | RS-2 | 34 ROSELAND | Verified | 4/1/2008 - |
| 25-21-405-026-0000 | 11567 S LA SALLE ST | Owned by City - | RS-3 | 34 WEST PULLMAN | Unverified - | - |
| 25-21-107-025-0000 | 11114 S STEWART AVE | Owned by City - | RS-3 | 34 ROSELAND | Unverified - | - |
| 25-16-411-025-0000 | 338 W 109TH ST | Owned by City - | RS-3 | 34 ROSELAND | Unverified - | - |
| 25-16-411-035-0000 | 312 W 109TH ST | Owned by City - | RS-3 | 34 ROSELAND | Unverified - | - |
| 25-16-412-039-0000 | 10854 S WENTWORTH AVE | Owned by City - | RS-3 | 34 ROSELAND | Unverified - | - |
| 25-16-417-008-0000 | 10925 S WENTWORTH AVE | Owned by City - | RS-3 | 34 ROSELAND | Unverified - | - |
| 25-16-417-019-0000 25-21-205-024-0000 | 105 W 109TH ST 254 W 112TH ST | Owned by City - Owned by City - | RS-3 RS-3 | 34 ROSELAND 34 ROSELAND | Unverified - Unverified - | - |
| 25-21-206-027-0000 | 100 W 112TH ST | Owned by City - | RS-3 | 34 ROSELAND | Unverified - | |
| 25-21-207-026-0000 | 48 W 112TH ST | Owned by City - | RS-3 | 34 ROSELAND | Unverified - | _ |
| 25-21-213-009-0000 | 229 W 112TH PL | Owned by City - | RS-3 | 34 ROSELAND | Unverified - | _ |
| 25-21-228-028-0000 | 134 W 115TH ST | Owned by City - | RS-3 | 34 ROSELAND | Unverified - | - |
| 25-19-206-004-0000 | 1605 W PRYOR AVE | Owned by City - | RM-5 | 34 MORGAN PARK | Unverified - | - |
| 25-19-206-008-0000 | 1620 W MONTEREY AVE | Owned by City - | RT-4 | 34 MORGAN PARK | Unverified - | - |
| 25-16-423-011-0000 | 323 W 110TH ST | Owned by City - | RS-3 | 34 ROSELAND | Unverified - | - |
| 25-16-202-006-0000 | 139 W 103RD ST | Owned by City - | RS-3 | 34 ROSELAND | Unverified - | - |
| 25-20-416-039-0000 | 11744 S SANGAMON ST | Owned by City - | RS-3 | 34 WEST PULLMAN | Unverified - | - |
| 25-20-417-011-0000 | 11729 S SANGAMON ST | Owned by City - | RS-3 | 34 WEST PULLMAN | Unverified - | = |
| 25-17-330-029-0000 | 1240 W 110TH PL | Owned by City - | RS-3 | 34 MORGAN PARK | Unverified - | - |
| 25-16-427-007-0000 | 331 W 110TH PL | Owned by City - | RS-3 | 34 ROSELAND | Unverified - | - |
| 25-28-101-030-0000 25-28-102-040-0000 | 11928 S UNION AVE 636 W 120TH ST | Owned by City - Owned by City - | RS-3 RT-4 | 34 WEST PULLMAN 34 WEST PULLMAN | Unverified - Partially Verified - | - |
| 25-28-103-005-0000 | 615 W 119TH ST | Owned by City - | B1-1 | 34 WEST PULLMAN | Verified | 1/10/2005 - |
| 25-16-423-020-0000 | 346 W 110TH PL | Owned by City - | RS-3 | 34 ROSELAND | Unverified - | |
| 25-19-406-015-0000 | 11608 S WATKINS AVE | Owned by City - | RS-2 | 34 MORGAN PARK | Verified | 10/24/2006 - |
| 25-28-113-025-0000 | 12002 S NORMAL AVE | Owned by City - | RS-3 | 34 WEST PULLMAN | Partially Verified | 11/5/1984 - |
| 25-29-209-017-0000 | 12102 S GREEN ST | Owned by City - | PMD 10 | 34 WEST PULLMAN | Unverified - | = |
| 25-28-103-004-0000 | 617 W 119TH ST | Owned by City - | B1-1 | 34 WEST PULLMAN | Unverified - | - |
| 25-28-103-027-0000 | 11914 S WALLACE ST | Owned by City - | RS-3 | 34 WEST PULLMAN | Unverified - | - |
| 25-28-102-001-0000 | 655 W 119TH ST | Owned by City - | B1-1 | 34 WEST PULLMAN | Unverified - | - |
| 25-28-109-019-0000 | 12032 S UNION AVE | Owned by City - | RS-3 | 34 WEST PULLMAN | Unverified - | - |
| 25-29-201-013-0000 | 915 W 119TH ST | Owned by City - | PMD 10 | 34 WEST PULLMAN | Unverified - | - |
| 25-29-201-017-0000 | 901 W 119TH ST | Owned by City - | PMD 10 | 34 WEST PULLMAN | Unverified - | - |
| 25-29-202-002-0000 | 844 W 120TH ST | Owned by City - | PMD 10 | 34 WEST PULLMAN | Unverified - | - |
| 25-21-327-001-0000 25-16-215-053-0000 | 11807 S HALSTED ST 10610 S LAFAYETTE AVE | Owned by City - Owned by City - | C1-1 RS-3 | 34 WEST PULLMAN 34 ROSELAND | Unverified - Unverified - | - |
| 25-16-217-006-0000 25-16-217-006-0000 | 339 W 106TH PL | Owned by City - | RS-3 RS-2 | 34 ROSELAND 34 ROSELAND | Unverified - | - |
| 25-16-217-085-0000 | 341 W 106TH PL | Owned by City - | RS-2 | 34 ROSELAND | Unverified - | - |
| 25-20-104-037-0000 | 1300 W 112TH ST | Owned by City - | RS-2 | 34 MORGAN PARK | Unverified - | = |
| 25-21-123-002-0000 | 11305 S EGGLESTON AVE | Owned by City - | RS-2 | 34 ROSELAND | Unverified - | - |
| 25-16-417-003-0000 | 10909 S WENTWORTH AVE | Owned by City - | RS-3 | 34 ROSELAND | Unverified - | - |
| 25-21-226-028-0000 | 11438 S YALE AVE | Owned by City - | RS-3 | 34 ROSELAND | Unverified - | - |
| 25-16-104-015-0000 | 509 W 103RD ST | Owned by City - | B3-1 | 34 ROSELAND | Unverified - | = |
| 25-17-323-011-0000 | 1409 W 109TH PL | Owned by City - | RS-3 | 34 MORGAN PARK | Unverified - | - |
| 25-17-324-010-0000 | 1335 W 109TH PL | Owned by City - | RS-3 | 34 MORGAN PARK | Unverified - | - |
| 25-16-202-062-0000 | 44 W 103RD PL | Owned by City - | RS-3 | 34 ROSELAND | Unverified - | - |
| 25-21-229-007-0000 | 45 W 114TH ST | Owned by City - | RS-3 | 34 ROSELAND | Unverified - | - |
| 25-21-229-012-0000 | 27 W 114TH ST | Owned by City - | RS-3 | 34 ROSELAND | Unverified - | - |
| 25-21-229-050-0000 | 11432 S STATE ST | Owned by City - | RS-3 | 34 ROSELAND | Unverified - | Ē |
| 25-20-416-024-0000 25-16-205-014-0000 | 11706 S SANGAMON ST 56 W 104TH ST | Owned by City - Owned by City - | RS-3 RS-3 | 34 WEST PULLMAN 34 ROSELAND | Unverified - Unverified - | - |
| 25-16-205-014-0000 25-16-206-020-0000 | 247 W 104TH ST | Owned by City - | RS-3 | 34 ROSELAND 34 ROSELAND | Unverified - | - |
| 10 200 020 0000 | = /· 10······01 | - mica by city | 3 | | | - |
| | | | | | | |

| 25-16-206-063-0000 | 214 W 104TH PL | Owned by City - | RS-2 | 34 ROSELAND | Unverified | |
|------------------------------------------|--------------------------------------------|------------------------------------|--------------|------------------------------------|----------------------------------|------------|
| 25-28-101-029-0000 | 11926 S UNION AVE | Owned by City - | RS-3 | 34 WEST PULLMAN | Unverified | - |
| 25-29-209-034-0000 | 856 W 122ND ST | Owned by City - Owned by City - | PMD 10 | 34 WEST PULLMAN | Unverified | - |
| 25-28-101-026-0000 25-21-404-005-0000 | 11914 S UNION AVE 145 W 115TH ST | Owned by City - Owned by City - | RS-3 RS-3 | 34 WEST PULLMAN 34 WEST PULLMAN | Unverified Verified | 3/3/2010 - |
| 25-16-423-019-0000 | 348 W 110TH PL | Owned by City - | RS-3 | 34 ROSELAND | Unverified | 3/3/2010 |
| 25-28-103-026-0000 | 614 W 120TH ST | Owned by City - | RT-4 | 34 WEST PULLMAN | Unverified | _ |
| 25-28-109-003-0000 | 721 W 120TH ST | Owned by City - | RS-3 | 34 WEST PULLMAN | Unverified | |
| 25-29-201-014-0000 | 909 W 119TH ST | Owned by City - | PMD 10 | 34 WEST PULLMAN | Unverified | |
| 25-29-210-003-0000 | 12109 S GREEN ST | Owned by City - | PMD 10 | 34 WEST PULLMAN | Unverified | - |
| 25-32-201-001-0000 | 959 W 127TH ST | Owned by City - | RS-2 | 34 WEST PULLMAN | Unverified | - |
| 25-28-119-042-0000 | 12103 S LOWE AVE | Owned by City - | RS-3 | 34 WEST PULLMAN | Unverified | - |
| 25-28-101-037-0000 | 11946 S UNION AVE | Owned by City - | RS-3 | 34 WEST PULLMAN | Unverified | - |
| 25-20-418-035-0000 25-16-218-009-0000 | 11700 S HALSTED ST 145 W 106TH PL | Owned by City - Owned by City - | B3-1 RS-3 | 34 WEST PULLMAN 34 ROSELAND | Unverified Unverified | |
| 25-16-400-033-0000 | 344 W 107TH PL | Owned by City - | RS-2 | 34 ROSELAND | Unverified | |
| 25-16-408-017-0000 | 252 W 108TH PL | Owned by City - | RS-3 | 34 ROSELAND | Unverified | _ |
| 25-21-422-021-0000 | 354 W 119TH ST | Owned by City - | B1-1 | 34 WEST PULLMAN | Unverified | |
| 25-16-412-001-0000 | 259 W 108TH PL | Owned by City - | RS-3 | 34 ROSELAND | Unverified | |
| 25-16-419-019-0000 | 334 W 110TH ST | Owned by City - | RS-3 | 34 ROSELAND | Unverified | - |
| 25-16-419-028-0000 | 308 W 110TH ST | Owned by City - | RS-3 | 34 ROSELAND | Unverified | |
| 25-21-208-025-0000 | 306 W 112TH PL | Owned by City - | RS-3 | 34 ROSELAND | Unverified | - |
| 25-21-218-003-0000 | 249 W 113TH ST | Owned by City - | RS-3 | 34 ROSELAND | Unverified | - |
| 25-17-307-005-0000 | 1245 W 107TH PL | Owned by City - | RS-3 | 34 MORGAN PARK | Unverified | - |
| 25-16-422-031-0000 | 10932 S STATE ST | Owned by City - | RS-3 RS-2 | 34 ROSELAND | Unverified | - |
| 25-16-107-033-0000 25-16-202-005-0000 | 446 W 104TH ST 143 W 103RD ST | Owned by City - Owned by City - | RS-3 | 34 ROSELAND 34 ROSELAND | Unverified Unverified | |
| 25-16-202-059-0000 | 54 W 103RD PL | Owned by City - | RS-3 | 34 ROSELAND | Unverified | |
| 25-21-230-017-0000 | 3 W 114TH PL | Owned by City - | RS-3 | 34 ROSELAND | Unverified | _ |
| 25-21-309-002-0000 | 423 W 115TH ST | Owned by City - | RS-3 | 34 WEST PULLMAN | Unverified | _ |
| 25-16-206-022-0000 | 241 W 104TH ST | Owned by City - | RS-3 | 34 ROSELAND | Unverified | |
| 25-29-109-026-0000 | 12114 S LOOMIS ST | Owned by City - | RT-4 | 34 WEST PULLMAN | Unverified | |
| 25-21-429-008-0000 | 11823 S LAFAYETTE AVE | Owned by City - | RS-3 | 34 WEST PULLMAN | Unverified | |
| 25-28-104-025-0000 | 552 W 120TH ST | Owned by City - | RT-4 | 34 WEST PULLMAN | Partially Verified | |
| 25-28-109-009-0000 | 701 W 120TH ST | Owned by City - | RT-4 | 34 WEST PULLMAN | Unverified | - |
| 25-21-417-005-0000 | 215 W 117TH ST | Owned by City - | RS-3 | 34 WEST PULLMAN | Unverified | |
| 25-28-303-030-0000 | 12342 S WALLACE ST | Owned by City - | RS-3 | 34 WEST PULLMAN | Unverified | - |
| 25-16-202-063-0000 | 46 W 103RD PL | Owned by City - | RS-3 | 34 ROSELAND | Partially Verified | - |
| 25-21-419-024-0000 25-28-101-017-0000 | 11732 S PERRY AVE 11929 S EMERALD AVE | Owned by City - Owned by City - | RS-3 RS-3 | 34 WEST PULLMAN 34 WEST PULLMAN | Unverified Unverified | - |
| 25-28-101-017-0000 | 12001 S WALLACE ST | Owned by City - | RT-4 | 34 WEST PULLMAN | Partially Verified | |
| 25-28-200-004-0000 | 349 W 119TH ST | Owned by City - | B1-1 | 34 WEST PULLMAN | Unverified | |
| 25-21-429-045-0000 | 11832 S STATE ST | Owned by City - | RS-3 | 34 WEST PULLMAN | Unverified | _ |
| 25-21-330-045-0000 | 658 W 119TH ST | Owned by City - | B1-1 | 34 WEST PULLMAN | Unverified | |
| 25-28-108-020-0000 | 12002 S EMERALD AVE | Owned by City - | RS-3 | 34 WEST PULLMAN | Partially Verified | |
| 25-29-109-020-0000 | 12100 S LOOMIS ST | Owned by City - | RT-4 | 34 WEST PULLMAN | Unverified | |
| 25-28-113-010-0000 | 12019 S PARNELL AVE | Owned by City - | RS-3 | 34 WEST PULLMAN | Unverified | |
| 25-17-412-046-0000 | 1111 W 110TH ST | Owned by City - | RS-3 | 34 MORGAN PARK | Partially Verified | - |
| 25-20-224-008-0000 | 11440 S CARPENTER ST | Owned by City - | RS-2 | 34 MORGAN PARK | Unverified | - |
| 25-20-412-008-0000 | 820 W 117TH ST | Owned by City - | RS-3 | 34 WEST PULLMAN | Unverified | - |
| 25-21-421-026-0000 25-20-418-005-0000 | 11757 S LAFAYETTE AVE 11711 S PEORIA ST | Owned by City - Owned by City - | RS-3 RS-3 | 34 WEST PULLMAN 34 WEST PULLMAN | Unverified Unverified | - |
| 25-16-424-001-0000 | 257 W 110TH ST | Owned by City - | RS-3 | 34 ROSELAND | Partially Verified | |
| 25-19-406-017-0000 | 11616 S WATKINS AVE | Owned by City - | RS-2 | 34 MORGAN PARK | Unverified | _ |
| 25-18-416-001-0000 | 11002 S ASHLAND AVE | Owned by City - | RS-3 | 34 MORGAN PARK | Unverified | _ |
| 25-09-324-036-0000 | 732 W 103RD ST | Owned by City - | RS-3 | 34 WASHINGTON HEIGHTS | Partially Verified | - |
| 25-19-224-038-0000 | 1930 W 115TH ST | Owned by City - | B1-1 | 34 MORGAN PARK | Unverified | |
| 25-29-109-025-0000 | 12112 S LOOMIS ST | Owned by City - | RT-4 | 34 WEST PULLMAN | Unverified | |
| 25-28-112-003-0000 | 549 W 120TH ST | Owned by City - | RT-4 | 34 WEST PULLMAN | Unverified | |
| 25-17-313-024-0000 | 1348 W 109TH ST | Owned by City - | RS-3 | 34 MORGAN PARK | Unverified | |
| 25-28-101-025-0000 | 11953 S EMERALD AVE | Owned by City - | RT-4 | 34 WEST PULLMAN | Partially Verified | - |
| 25-29-109-029-0000 25-16-204-028-0000 | 12122 S LOOMIS ST 122 W 104TH ST | Owned by City - Owned by City - | RT-4 B2-2 | 34 WEST PULLMAN 34 ROSELAND | Unverified Unverified | - |
| 25-29-210-010-0000 | 12125 S GREEN ST | Owned by City - | PMD 10 | 34 WEST PULLMAN | Unverified | |
| 25-21-329-041-0000 | 710 W 119TH ST | Owned by City - | B1-1 | 34 WEST PULLMAN | Unverified | _ |
| 25-16-419-027-0000 | 310 W 110TH ST | Owned by City - | RS-3 | 34 ROSELAND | Partially Verified | |
| 25-28-106-026-0000 | 11918 S EGGLESTON AVE | Owned by City - | RS-3 | 34 WEST PULLMAN | Unverified | |
| 25-17-318-007-0000 | 1425 W 109TH ST | Owned by City - | RS-3 | 34 MORGAN PARK | Unverified | |
| 25-16-204-017-0000 | 119 W 103RD PL | Owned by City - | RS-3 | 34 ROSELAND | Partially Verified | |
| 25-28-104-007-0000 | 537 W 119TH ST | Owned by City - | B1-1 | 34 WEST PULLMAN | Unverified | - |
| 25-16-210-063-0000 | 238 W 105TH PL | Owned by City - | RS-2 | 34 ROSELAND | Partially Verified | - |
| 25-16-428-014-0000 | 213 W 110TH PL | Owned by City - | RS-3 | 34 ROSELAND | Partially Verified Unverified | - |
| 25-21-405-007-0000 25-20-418-034-0000 | 107 W 115TH ST 823 W 117TH ST | Owned by City - Owned by City - | RS-3 RS-3 | 34 WEST PULLMAN 34 WEST PULLMAN | Unverified Partially Verified | - |
| 25-17-222-028-0000 | 10510 S HALSTED ST | Owned by City - | B3-1 | 34 WASHINGTON HEIGHTS | Unverified | |
| 25-29-210-005-0000 | 12113 S GREEN ST | Owned by City - | PMD 10 | 34 WEST PULLMAN | Unverified | _ |
| 25-29-109-027-0000 | 12118 S LOOMIS ST | Owned by City - | RT-4 | 34 WEST PULLMAN | Unverified | - |
| 25-29-109-023-0000 | 12108 S LOOMIS ST | Owned by City - | RT-4 | 34 WEST PULLMAN | Unverified | - |
| 25-17-318-005-0000 | 1429 W 109TH ST | Owned by City - | RS-3 | 34 MORGAN PARK | Unverified | |
| 25-19-224-037-0000 | 1938 W 115TH ST | Owned by City - | RS-3 | 34 MORGAN PARK | Unverified | |
| 25-21-405-027-0000 | 11571 S LA SALLE ST | Owned by City - | RS-3 | 34 WEST PULLMAN | Unverified | |
| 25-21-427-014-0000 | 11835 S LA SALLE ST | Owned by City - | RS-3 | 34 WEST PULLMAN | Unverified | - |
| 25-19-227-025-0000 | 11452 S DAVOL ST | Owned by City - | RS-2 | 34 MORGAN PARK | Unverified | - |
| 25-28-109-001-0000 25-21-429-041-0000 | 725 W 120TH ST 11825 S LAFAYETTE AVE | Owned by City - Owned by City - | RS-3 RS-3 | 34 WEST PULLMAN 34 WEST PULLMAN | Partially Verified Unverified | - |
| 25-21-332-021-0000 | 11816 S PARNELL AVE | Owned by City - | RS-2 | 34 WEST PULLMAN | Unverified | |
| 25-28-200-003-0000 | 353 W 119TH ST | Owned by City - | B1-1 | 34 WEST PULLMAN | Unverified | _ |
| 25-28-125-018-0000 | 12212 S UNION AVE | Owned by City - | RS-3 | 34 WEST PULLMAN | Unverified | - |
| 25-21-403-022-0000 | 11541 S YALE AVE | Owned by City - | RS-3 | 34 WEST PULLMAN | Unverified | - |
| 25-17-330-046-0000 | 1222 W 110TH PL | Owned by City - | RS-3 | 34 MORGAN PARK | Unverified | |
| 25-21-402-008-0000 | 11515 S PRINCETON AVE | Owned by City - | RS-3 | 34 WEST PULLMAN | Unverified | - |
| 25-21-300-026-0000 | 720 W 116TH ST | Owned by City - | RS-2 | 34 WEST PULLMAN | Partially Verified | - |
| 25-20-219-006-0000 | 11357 S MAY ST | Owned by City - | RS-2 | 34 MORGAN PARK | Partially Verified | - |
| 25-21-405-008-0000 25-21-424-025-0000 | 103 W 115TH ST 11836 S YALE AVE | Owned by City - | RS-3 RS-3 | 34 WEST PULLMAN 34 WEST PULLMAN | Unverified Unverified | - |
| 25-21-410-006-0000 | 11615 S PRINCETON AVE | Owned by City - Owned by City - | RS-3 | 34 WEST PULLMAN | Unverified | - |
| 25-28-200-001-0000 | 359 W 119TH ST | Owned by City - | B1-1 | 34 WEST PULLMAN | Unverified | |
| 25-28-107-039-0000 | 419 W 119TH ST | Owned by City - | B1-1 | 34 WEST PULLMAN | Unverified | - |
| 25-19-225-022-0000 | 11479 S CHURCH ST | Owned by City - | RS-2 | 34 MORGAN PARK | Unverified | _ |
| 25-21-426-022-0000 | 11838 S LA SALLE ST | Owned by City - | RS-3 | 34 WEST PULLMAN | Unverified | - |
| 25-20-209-031-0000 | 1022 W 112TH PL | Owned by City - | RS-2 | 34 MORGAN PARK | Partially Verified | - |
| | | | | | | |

| 25-21-308-023-0000 | 444 W 116TH ST | Owned by City - | RS-2 | 34 WEST PULLMAN | Unverified | _ | _ |
|--------------------------------------------------------------------------------------------------------------------------------------------------------|-------------------------------------------------------------------------------------------------------------------------------------|---------------------------------------------------------------------------------|------------------------------|--------------------------------------------------------------------|----------------------------------------------------------------------|-------------|---|
| 25-29-210-011-0000 | 12129 S GREEN ST | Owned by City - | PMD 10 | 34 WEST PULLMAN | Unverified | - | - |
| 25-28-118-013-0000 | 12139 S UNION AVE | Owned by City - | RS-3 | 34 WEST PULLMAN | Unverified | - | - |
| 25-28-113-007-0000 | 12009 S PARNELL AVE | Owned by City - | RS-3 | 34 WEST PULLMAN | Unverified | - | - |
| 25-18-416-006-0000 | 11028 S ASHLAND AVE | Owned by City - | RS-3 | 34 MORGAN PARK | Unverified | - | - |
| 25-21-404-015-0000 | 11531 S WENTWORTH AVE | Owned by City - | RS-3 | 34 WEST PULLMAN | Unverified | - | - |
| 25-19-227-006-0000 | 11419 S WATKINS AVE | Owned by City - | RS-2 | 34 MORGAN PARK | Unverified | - | - |
| 25-21-106-035-0000 | 11154 S EGGLESTON AVE | Owned by City - | RS-2 | 34 ROSELAND | Partially Verified | - | - |
| 25-20-102-019-0000 | 11123 S BISHOP ST | Owned by City - | RS-2 | 34 MORGAN PARK | Unverified | - | - |
| 25-21-425-038-0000 | 224 W 119TH ST | Owned by City - | B1-1 | 34 WEST PULLMAN | Unverified | - | - |
| 25-28-100-020-0000 | 12000 S EMERALD AVE | Owned by City - | RS-3 | 34 WEST PULLMAN | Partially Verified | _ | |
| 25-16-214-023-0000 | 10561 S LA SALLE ST | Owned by City - | RS-3 | 34 ROSELAND | Partially Verified | - | - |
| 25-16-105-001-0000 | 455 W 103RD ST | Owned by City - | RS-3 | 34 ROSELAND | Unverified | - | - |
| 25-17-414-016-0000 | 1158 W 110TH PL | Owned by City - | RS-3 | 34 MORGAN PARK | Partially Verified | _ | _ |
| 25-21-428-006-0000 | 11829 S PERRY AVE | Owned by City - | RS-3 | 34 WEST PULLMAN | Unverified | _ | |
| 25-21-411-022-0000 | 11606 S WENTWORTH AVE | Owned by City - | RS-3 | 34 WEST PULLMAN | Partially Verified | _ | |
| 25-20-412-007-0000 | 826 W 117TH ST | Owned by City - | RS-3 | 34 WEST PULLMAN | Unverified | _ | |
| 25-28-113-001-0000 | 525 W 120TH ST | Owned by City - | RT-4 | 34 WEST PULLMAN | Partially Verified | _ | |
| 25-28-122-029-0000 | 12146 S EGGLESTON AVE | Owned by City - | RS-2 | 34 WEST PULLMAN | Unverified | _ | |
| 25-17-322-029-0000 | 1534 W 110TH ST | Owned by City - | RS-3 | 34 MORGAN PARK | Unverified | _ | |
| 25-21-323-031-0000 | 11701 S WALLACE ST | Owned by City - | RS-2 | 34 WEST PULLMAN | Partially Verified | _ | |
| 25-21-230-007-0000 | 37 W 114TH PL | Owned by City - | RS-3 | 34 ROSELAND | Unverified | _ | _ |
| 25-29-213-081-0000 | 12254 S CARPENTER ST | Owned by City - | RS-2 | 34 WEST PULLMAN | Unverified | _ | _ |
| 25-19-225-021-0000 | 11475 S CHURCH ST | Owned by City - | RS-2 | 34 MORGAN PARK | Partially Verified | - | - |
| 25-20-216-028-0000 | 11312 S MORGAN ST | Owned by City - | RS-2 | 34 MORGAN PARK | Unverified | - | - |
| 25-17-333-007-0000 | 1343 W 110TH PL | Owned by City - | RS-3 | 34 MORGAN PARK | Partially Verified | _ | |
| 25-19-202-012-0000 | 11115 S VINCENNES AVE | Owned by City - | B3-1 | 34 MORGAN PARK | Partially Verified | _ | |
| 25-20-102-010-0000 | 1413 W 111TH ST | Owned by City - | B3-1 | 34 MORGAN PARK | Unverified | _ | |
| 25-16-216-058-0000 | 10622 S STATE ST | Owned by City - | RS-3 | 34 ROSELAND | Partially Verified | _ | |
| 25-28-116-008-0000 | 12119 S HALSTED ST | Owned by City - | C1-1 | 34 WEST PULLMAN | Unverified | _ | _ |
| 25-16-202-020-0000 | 61 W 103RD ST | Owned by City - | B3-1 | 34 ROSELAND | Unverified | - | _ |
| 25-21-213-013-0000 | 219 W 112TH PL | Owned by City - | RS-3 | 34 ROSELAND | Unverified | - | _ |
| 25-28-105-007-0000 | 507 W 119TH ST | Owned by City - | B1-1 | 34 WEST PULLMAN | Unverified | - | _ |
| 25-28-107-015-0000 | 11929 S EGGLESTON AVE | Owned by City - | RS-3 | 34 WEST PULLMAN | Unverified | - | _ |
| 25-20-419-011-0000 | 11829 S RACINE AVE | Owned by City - | PMD 10 | 34 WEST PULLMAN | Unverified | - | _ |
| 25-16-214-014-0000 | 10543 S LA SALLE ST | Owned by City - | RS-3 | 34 ROSELAND | Partially Verified | _ | _ |
| 25-17-324-012-0000 | 1331 W 109TH PL | Owned by City - | RS-3 | 34 MORGAN PARK | Partially Verified | - | _ |
| 25-19-223-001-0000 | 11305 S HOMEWOOD AVE | Owned by City - | RS-2 | 34 MORGAN PARK | Unverified | _ | _ |
| 25-19-414-020-0000 | 11804 S WATKINS AVE | Owned by City - | RS-2 | 34 MORGAN PARK | Unverified | _ | _ |
| 25-20-216-027-0000 | 11310 S MORGAN ST | Owned by City - | RS-2 | 34 MORGAN PARK | Unverified | _ | _ |
| 25-16-210-062-0000 | 240 W 105TH PL | Owned by City - | RS-2 | 34 ROSELAND | Partially Verified | _ | _ |
| 25-28-127-034-0000 | 12248 S WALLACE ST | Owned by City - | RS-3 | 34 WEST PULLMAN | Unverified | | |
| 25-21-412-010-0000 | 156 W 117TH ST | Owned by City - | RS-3 | 34 WEST PULLMAN | Unverified | | |
| 25-21-329-040-0000 | 714 W 119TH ST | Owned by City - | B1-1 | 34 WEST PULLMAN | Unverified | _ | _ |
| 25-08-310-006-0000 | 10156 S ELIZABETH ST | Owned by City - | RS-2 | 34 WASHINGTON HEIGHTS | Partially Verified | _ | _ |
| 25-20-218-005-0000 | 11349 S RACINE AVE | Owned by City - | RS-2 | 34 MORGAN PARK | Unverified | _ | _ |
| 25-28-116-012-0000 | 12129 S HALSTED ST | Owned by City - | C1-1 | 34 WEST PULLMAN | Unverified | _ | _ |
| 25-17-319-039-0000 | 1320 W 109TH PL | Owned by City - | RS-3 | 34 MORGAN PARK | Unverified | _ | _ |
| 25-21-403-035-0000 | 11528 S WENTWORTH AVE | Owned by City - | RS-3 | 34 WEST PULLMAN | Unverified | - | _ |
| 25-29-207-005-0000 | 12100 S PEORIA ST | Owned by City - | PMD 10 | 34 WEST PULLMAN | Unverified | _ | |
| 25-21-201-013-0000 | 219 W 111TH ST | Owned by City - | B3-1 | 34 ROSELAND | Unverified | _ | |
| 25-28-103-041-0000 | 608 W 120TH ST | Owned by City - | RT-4 | 34 WEST PULLMAN | Partially Verified | - | - |
| 25-17-330-009-0000 | 1235 W 110TH ST | Owned by City - | RS-3 | 34 MORGAN PARK | Unverified | - | - |
| 25-21-414-014-0000 | 11739 S STEWART AVE | Owned by City - | RS-3 | 34 WEST PULLMAN | Unverified | - | - |
| 25-28-106-014-0000 | 11931 S NORMAL AVE | Owned by City - | RS-3 | 34 WEST PULLMAN | Unverified | - | - |
| 25-29-210-007-0000 | 12119 S GREEN ST | Owned by City - | PMD 10 | 34 WEST PULLMAN | Unverified | - | - |
| 25-28-103-022-0000 | 11947 S LOWE AVE | Owned by City - | RS-3 | 34 WEST PULLMAN | Partially Verified | - | - |
| 25-28-102-009-0000 | 11915 S UNION AVE | Owned by City - | RS-3 | 34 WEST PULLMAN | Unverified | - | - |
| 25-28-108-025-0000 | 12018 S EMERALD AVE | Owned by City - | RS-3 | 34 WEST PULLMAN | Unverified | - | - |
| 25-21-323-004-0000 | 547 W 117TH ST | Owned by City - | RS-2 | 34 WEST PULLMAN | Unverified | - | - |
| 25-17-333-001-0000 | 1357 W 110TH PL | Owned by City - | RS-3 | 34 MORGAN PARK | Partially Verified | - | - |
| 25-28-113-012-0000 | 12027 S PARNELL AVE | Owned by City - | RS-3 | 34 WEST PULLMAN | Unverified | - | - |
| 25-21-330-044-0000 | 636 W 119TH ST | Owned by City - | B1-1 | 34 WEST PULLMAN | Partially Verified | - | - |
| 25-29-210-009-0000 | 12123 S GREEN ST | Owned by City - | PMD 10 | 34 WEST PULLMAN | Unverified | - | - |
| 25-21-426-017-0000 | 11820 S LA SALLE ST | Owned by City - | RS-3 | 34 WEST PULLMAN | Unverified | - | - |
| 25-17-331-025-0000 | 1456 W 111TH ST | Owned by City - | RT-4 | 34 MORGAN PARK | Unverified | - | - |
| 25-29-105-009-0000 | 1405 W 120TH ST | Owned by City - | RS-2 | 34 WEST PULLMAN | Unverified | - | - |
| 25-21-425-035-0000 | 204 W 119TH ST | Owned by City - | B1-1 | 34 WEST PULLMAN | Unverified | - | - |
| 25-16-206-095-0000 | 334 W 104TH PL | Owned by City - | RS-2 | 34 ROSELAND | Partially Verified | - | - |
| 25-28-104-026-0000 | 548 W 120TH ST | Owned by City - | RT-4 | 34 WEST PULLMAN | Unverified | - | - |
| 25-28-201-010-0000 | 301 W 119TH ST | Owned by City - | B1-1 | 34 WEST PULLMAN | Partially Verified | - | - |
| 25-21-331-029-0000 | 624 W 119TH ST | Owned by City - | B1-1 | 34 WEST PULLMAN | Unverified | - | - |
| 25-21-411-019-0000 | 11653 S YALE AVE | Owned by City - | RS-3 | 34 WEST PULLMAN | Unverified | - | - |
| 25-21-334-026-0000 | 448 W 119TH ST | Owned by City - | B1-1 | 34 WEST PULLMAN | Unverified | - | - |
| 25-16-423-008-0000 | 337 W 110TH ST | Owned by City - | RS-3 | 34 ROSELAND | Partially Verified | - | - |
| 25-21-422-012-0000 | 11831 S STEWART AVE | Owned by City - | RS-3 | 34 WEST PULLMAN | Unverified | Ē | - |
| 25-28-116-014-0000 | 12135 S HALSTED ST | Owned by City - | C1-1 | 34 WEST PULLMAN | Unverified | Ē | - |
| 25-21-201-014-0000 | 217 W 111TH ST | Owned by City - | B3-1 | 34 ROSELAND | Unverified | - | - |
| 25-21-410-007-0000 25-28-304-014-0000 | 11619 S PRINCETON AVE | Owned by City - | RS-3 | 34 WEST PULLMAN | Unverified | - | - |
| | 12327 S WALLACE ST | Owned by City - | RS-3 | 34 WEST PULLMAN | Unverified | - | - |
| 25-21-414-011-0000 | 11727 S STEWART AVE | Owned by City - | RS-3 | 34 WEST PULLMAN | Unverified | - | - |
| 25-17-303-006-0000 | 10726 S LOOMIS ST | Owned by City - | RS-3 | 34 MORGAN PARK | Partially Verified | - | - |
| 25-21-230-014-0000 | 11 W 114TH PL | Owned by City - | RS-3 | 34 ROSELAND | Partially Verified | - | - |
| 25-28-110-001-0000 25-29-109-028-0000 | 657 W 120TH ST | Owned by City - | RT-4 | 34 WEST PULLMAN | Unverified | - | - |
| 25-29-109-028-0000 25-28-101-012-0000 | 12120 S LOOMIS ST 11917 S EMERALD AVE | Owned by City - Owned by City - | RT-4 RS-3 | 34 WEST PULLMAN 34 WEST PULLMAN | Unverified Partially Verified | | - |
| 25-28-101-012-0000 25-29-109-031-0000 | 12100 S LOOMIS ST | Owned by City - Owned by City - | RS-3 RT-4 | 34 WEST PULLMAN 34 WEST PULLMAN | Unverified | - | - |
| 25-29-210-033-0000 | 12100 S LOOMIS ST 12138 S HALSTED ST | Owned by City - | M1-4 M1-1 | 34 WEST PULLMAN | Unverified | - | _ |
| 25-29-210-033-0000 | 11256 S CARPENTER ST | Owned by City - | RT-3.5 | 34 MORGAN PARK | Unverified | - | _ |
| 25-20-215-030-0000 | 11827 S RACINE AVE | Owned by City - | PMD 10 | 34 WEST PULLMAN | Unverified | - | _ |
| 25-28-201-001-0000 | 325 W 119TH ST | Owned by City - | B1-1 | 34 WEST PULLMAN | Unverified | - | _ |
| 25-28-201-001-0000 | 12110 S LOOMIS ST | Owned by City - | RT-4 | 34 WEST PULLMAN | Unverified | - | _ |
| | 11533 S WENTWORTH AVE | Owned by City - | RS-3 | 34 WEST PULLMAN | Unverified | - | _ |
| 25-21-404-016-0000 | 610 W 120TH ST | Owned by City - | RT-4 | 34 WEST PULLMAN | Partially Verified | - | _ |
| 25-21-404-016-0000 25-28-103-040-0000 | | | RS-3 | 34 WEST PULLMAN | Unverified | - | _ |
| 25-28-103-040-0000 | | | | | | | _ |
| 25-28-103-040-0000 25-21-404-036-0000 | 11530 S LA SALLE ST | | RS-3 | 34 WEST PULLMAN | | | |
| 25-28-103-040-0000 25-21-404-036-0000 25-28-110-010-0000 | 11530 S LA SALLE ST 12027 S UNION AVE | Owned by City - | RS-3 B3-1 | 34 WEST PULLMAN 34 ROSELAND | Unverified Unverified | - | _ |
| 25-28-103-040-0000 25-21-404-036-0000 25-28-110-010-0000 25-16-218-002-0000 | 11530 S LA SALLE ST 12027 S UNION AVE 10641 S WENTWORTH AVE | Owned by City - Owned by City - | B3-1 | 34 ROSELAND | Unverified | - | - |
| 25-28-103-040-0000 25-21-404-036-0000 25-28-110-010-0000 25-16-218-002-0000 25-18-416-002-0000 | 11530 S LA SALLE ST 12027 S UNION AVE 10641 S WENTWORTH AVE 11008 S ASHLAND AVE | Owned by City - Owned by City - Owned by City - | B3-1 RS-3 | 34 ROSELAND 34 MORGAN PARK | Unverified Unverified | - - | - |
| 25-28-103-040-0000 25-21-404-036-0000 25-28-110-010-0000 25-16-218-002-0000 | 11530 S LA SALLE ST 12027 S UNION AVE 10641 S WENTWORTH AVE | Owned by City - Owned by City - Owned by City - | B3-1 | 34 ROSELAND | Unverified | - - - | - |
| 25-28-103-040-0000 25-21-404-036-0000 25-28-110-010-0000 25-16-218-002-0000 25-18-416-002-0000 25-19-202-021-0000 | 11530 S LA SALLE ST 12027 S UNION AVE 10641 S WENTWORTH AVE 11008 S ASHLAND AVE 11235 S VINCENNES AVE | Owned by City - Owned by City - Owned by City - Owned by City - | B3-1 RS-3 RS-2 | 34 ROSELAND 34 MORGAN PARK 34 MORGAN PARK | Unverified Unverified Partially Verified | - | - |
| 25-28-103-040-0000 25-21-404-036-0000 25-28-110-010-0000 25-16-218-002-0000 25-18-416-002-0000 25-19-202-021-0000 25-28-105-008-0000 | 11530 S LA SALLE ST 12027 S UNION AVE 10641 S WENTWORTH AVE 11008 S ASHLAND AVE 11235 S VINCENNES AVE 505 W 119TH ST | Owned by City - | B3-1 RS-3 RS-2 B1-1 | 34 ROSELAND 34 MORGAN PARK 34 MORGAN PARK 34 WEST PULLMAN | Unverified Unverified Partially Verified Partially Verified | | |

| 25-29-109-030-0000 | 12124 S LOOMIS ST | Owned by City | - | RT-4 | 34 WEST PULLMAN | Unverified | - |
|------------------------------------------|----------------------------------------------|--------------------------------|---|--------------|-----------------------------------------|------------------------------------------|-------------|
| 25-29-201-024-0000 | 919 W 119TH ST | Owned by City | - | PMD 10 | 34 WEST PULLMAN | Partially Verified | - |
| 25-16-329-007-0000 25-16-500-006-0000 | 11032 S EGGLESTON AVE 348 W 105TH ST | Owned by City Owned by City | - | M1-1 RS-2 | 34 ROSELAND 34 ROSELAND | Partially Verified Unverified | - |
| 25-19-218-001-0000 | 11301 S VINCENNES AVE | Owned by City | - | RS-2 RS-2 | 34 MORGAN PARK | Unverified | |
| 25-28-116-009-0000 | 12123 S HALSTED ST | Owned by City | _ | C1-1 | 34 WEST PULLMAN | Unverified | |
| 25-21-421-058-0000 | 11727 S LAFAYETTE AVE | Owned by City | - | RS-3 | 34 WEST PULLMAN | Unverified | = = |
| 25-17-303-025-0000 | 10730 S LOOMIS ST | Owned by City | - | RS-3 | 34 MORGAN PARK | Unverified | - |
| 25-21-327-004-0000 | 749 W 118TH ST | Owned by City | - | C1-1 | 34 WEST PULLMAN | Unverified | = = |
| 25-17-324-011-0000 | 1333 W 109TH PL | Owned by City | - | RS-3 | 34 MORGAN PARK | Partially Verified | - |
| 25-16-214-020-0000 25-29-109-021-0000 | 10559 S LA SALLE ST 12102 S LOOMIS ST | Owned by City Owned by City | - | RS-3 RT-4 | 34 ROSELAND 34 WEST PULLMAN | Partially Verified Unverified | |
| 25-17-319-032-0000 | 1338 W 109TH PL | Owned by City | _ | RS-3 | 34 MORGAN PARK | Unverified | = = |
| 25-28-111-021-0000 | 605 W 120TH ST | Owned by City | - | RT-4 | 34 WEST PULLMAN | Partially Verified | |
| 25-20-111-020-0000 | 1209 W 112TH ST | Owned by City | - | RS-2 | 34 MORGAN PARK | Partially Verified | 6/14/2018 - |
| 25-21-400-007-0000 | 343 W 115TH ST | Owned by City | - | RS-3 | 34 WEST PULLMAN | Unverified | - |
| 25-21-329-036-0000 | 724 W 119TH ST | Owned by City | - | B1-1 | 34 WEST PULLMAN | Unverified | - |
| 25-28-109-008-0000 25-19-224-039-0000 | 709 W 120TH ST 1930 W 115TH ST | Owned by City Owned by City | - | RT-4 B1-1 | 34 WEST PULLMAN 34 MORGAN PARK | Unverified Unverified | - |
| 25-21-411-016-0000 | 11647 S YALE AVE | Owned by City | - | RS-3 | 34 WEST PULLMAN | Partially Verified | |
| 25-28-103-044-0000 | 600 W 120TH ST | Owned by City | - | RT-4 | 34 WEST PULLMAN | Unverified | |
| 25-29-209-015-0000 | 12143 S PEORIA ST | Owned by City | - | PMD 10 | 34 WEST PULLMAN | Partially Verified | - |
| 25-21-213-005-0000 | 241 W 112TH PL | Owned by City | - | RS-3 | 34 ROSELAND | Partially Verified | - |
| 25-16-213-027-0000 | 10605 S WENTWORTH AVE | Owned by City | - | RS-3 | 34 ROSELAND | Unverified | - |
| 25-19-406-016-0000 25-09-325-037-0000 | 11612 S WATKINS AVE 10210 S UNION AVE | Owned by City Owned by City | - | RS-2 RS-2 | 34 MORGAN PARK 34 WASHINGTON HEIGHTS | Unverified Partially Verified | - |
| 25-17-323-009-0000 | 1415 W 109TH PL | Owned by City | _ | RS-3 | 34 MORGAN PARK | Unverified | = = |
| 25-28-104-005-0000 | 543 W 119TH ST | Owned by City | - | B1-1 | 34 WEST PULLMAN | Unverified | |
| 25-17-320-039-0000 | 1202 W 109TH PL | Owned by City | - | RS-3 | 34 MORGAN PARK | Unverified | = = |
| 25-20-306-010-0000 | 1235 W 115TH ST | Owned by City | - | B3-2 | 34 WEST PULLMAN | Unverified | - |
| 25-17-320-006-0000 | 1245 W 109TH ST | Owned by City | - | RS-3 | 34 MORGAN PARK | Unverified | - |
| 25-21-401-007-0000 25-29-210-027-0000 | 307 W 115TH ST 12116 S HALSTED ST | Owned by City Owned by City | - | RS-3 M1-1 | 34 WEST PULLMAN 34 WEST PULLMAN | Unverified Unverified | |
| 25-20-225-018-0000 | 1004 W 115TH ST | Owned by City | - | RS-2 | 34 MORGAN PARK | Unverified | |
| 25-28-118-008-0000 | 12121 S UNION AVE | Owned by City | - | RS-3 | 34 WEST PULLMAN | Unverified | - |
| 25-21-331-036-0000 | 600 W 119TH ST | Owned by City | - | B1-1 | 34 WEST PULLMAN | Unverified | = = |
| 25-17-326-009-0000 | 1529 W 110TH ST | Owned by City | - | RS-3 | 34 MORGAN PARK | Partially Verified | - |
| 25-21-404-037-0000 | 11532 S LA SALLE ST | Owned by City | - | RS-3 | 34 WEST PULLMAN | Unverified | - |
| 25-28-110-007-0000 25-21-214-018-0000 | 12015 S UNION AVE 144 W 113TH ST | Owned by City Owned by City | - | RS-3 RS-3 | 34 WEST PULLMAN 34 ROSELAND | Partially Verified Unverified | |
| 25-20-215-045-0000 | 11326 S CARPENTER ST | Owned by City | - | RS-2 | 34 MORGAN PARK | Unverified | |
| 25-21-322-007-0000 | 11755 S LOWE AVE | Owned by City | - | RS-3 | 34 WEST PULLMAN | Unverified | - |
| 25-29-201-020-0000 | 11918 S PEORIA ST | Owned by City | - | PMD 10 | 34 WEST PULLMAN | Partially Verified | = = |
| 25-21-334-025-0000 | 452 W 119TH ST | Owned by City | - | B1-1 | 34 WEST PULLMAN | Unverified | - |
| 25-20-412-021-0000 | 11629 S GREEN ST | Owned by City | - | RS-3 | 34 WEST PULLMAN | Unverified | - |
| 25-28-111-009-0000 25-28-104-008-0000 | 12025 S LOWE AVE 535 W 119TH ST | Owned by City Owned by City | - | RS-3 B1-1 | 34 WEST PULLMAN 34 WEST PULLMAN | Unverified Unverified | - |
| 25-16-206-137-0000 | 334 W 104TH PL | Owned by City | - | RS-2 | 34 ROSELAND | Partially Verified | |
| 25-28-104-031-0000 | 11928 S PARNELL AVE | Owned by City | - | RS-3 | 34 WEST PULLMAN | Unverified | - |
| 25-29-109-022-0000 | 12106 S LOOMIS ST | Owned by City | - | RT-4 | 34 WEST PULLMAN | Unverified | |
| 25-20-225-019-0000 | 1000 W 115TH ST | Owned by City | - | RS-2 | 34 MORGAN PARK | Unverified | - |
| 25-28-118-010-0000 25-28-113-020-0000 | 12127 S UNION AVE 12049 S PARNELL AVE | Owned by City Owned by City | - | RS-3 RS-3 | 34 WEST PULLMAN 34 WEST PULLMAN | Unverified Unverified | - |
| 25-28-201-009-0000 | 305 W 119TH ST | Owned by City | - | B1-1 | 34 WEST PULLMAN | Unverified | |
| 25-28-200-006-0000 | 345 W 119TH ST | Owned by City | - | B1-1 | 34 WEST PULLMAN | Unverified | _ |
| 25-21-421-023-0000 | 11749 S LAFAYETTE AVE | Owned by City | - | RS-3 | 34 WEST PULLMAN | Unverified | = = |
| 25-19-203-014-0000 | 1601 W 111TH ST | Owned by City | - | B3-1 | 34 MORGAN PARK | Partially Verified | - |
| 25-21-421-024-0000 | 11751 S LAFAYETTE AVE | Owned by City | - | RS-3 | 34 WEST PULLMAN | Unverified | - |
| 25-21-407-009-0000 25-28-104-034-0000 | 11537 S LAFAYETTE AVE 11936 S PARNELL AVE | Owned by City Owned by City | - | RS-3 RS-3 | 34 WEST PULLMAN 34 WEST PULLMAN | Unverified Unverified | |
| 25-20-421-041-0000 | 902 W 119TH ST | Owned by City | _ | B3-1 | 34 WEST PULLMAN | Partially Verified | - |
| 25-28-105-005-0000 | 515 W 119TH ST | Owned by City | - | B1-1 | 34 WEST PULLMAN | Unverified | - |
| 25-20-416-048-0000 | 11746 S SANGAMON ST | Owned by City | - | RS-3 | 34 WEST PULLMAN | Unverified | |
| 25-21-417-047-0000 | 11718 S WENTWORTH AVE | Owned by City | - | RS-3 | 34 WEST PULLMAN | Partially Verified | - |
| 25-21-330-002-0000 25-19-414-034-0000 | 11805 S UNION AVE 11846 S WATKINS AVE | Owned by City Owned by City | - | RS-3 RS-2 | 34 WEST PULLMAN 34 MORGAN PARK | Unverified Unverified | - |
| 25-28-202-002-0000 | 247 W 119TH ST | Owned by City | - | B1-1 | 34 WEST PULLMAN | Unverified | |
| 25-18-416-003-0000 | 11014 S ASHLAND AVE | Owned by City | - | RS-3 | 34 MORGAN PARK | Partially Verified | - |
| 25-17-328-001-0000 | 1435 W 110TH ST | Owned by City | - | RS-3 | 34 MORGAN PARK | Unverified | = = |
| 25-29-104-005-0000 | 1447 W 120TH ST | Owned by City | - | RS-2 | 34 WEST PULLMAN | Unverified | - |
| 25-21-316-005-0000 | 11610 S STEWART AVE | Owned by City | - | RS-2 | 34 WEST PULLMAN | Unverified | - |
| 25-16-329-008-0000 25-16-429-014-0000 | 11041 S EGGLESTON AVE 105 W 110TH PL | Owned by City Owned by City | - | M1-1 RS-3 | 34 ROSELAND 34 ROSELAND | Partially Verified Partially Verified | |
| 25-17-331-026-0000 | 1454 W 111TH ST | Owned by City | - | RT-4 | 34 MORGAN PARK | Unverified | |
| 25-28-110-023-0000 | 639 W 120TH ST | Owned by City | - | RT-4 | 34 WEST PULLMAN | Partially Verified | = = |
| 25-29-105-007-0000 | 1409 W 120TH ST | Owned by City | - | RS-2 | 34 WEST PULLMAN | Unverified | - |
| 25-17-319-038-0000 | 1322 W 109TH PL | Owned by City | - | RS-3 | 34 MORGAN PARK | Unverified | - |
| 25-19-224-040-0000 | 1930 W 115TH ST | Owned by City | - | B1-1 | 34 MORGAN PARK | Unverified | - |
| 25-28-116-013-0000 25-29-105-049-0000 | 12133 S HALSTED ST 1419 W 120TH ST | Owned by City Owned by City | - | C1-1 RS-2 | 34 WEST PULLMAN 34 WEST PULLMAN | Unverified Unverified | |
| 25-28-112-002-0000 | 555 W 120TH ST | Owned by City | - | RT-4 | 34 WEST PULLMAN | Unverified | _ |
| 25-16-206-097-0000 | 340 W 105TH ST | Owned by City | - | RS-2 | 34 ROSELAND | Partially Verified | - |
| 25-29-209-016-0000 | 12145 S PEORIA ST | Owned by City | - | PMD 10 | 34 WEST PULLMAN | Partially Verified | |
| 25-17-330-048-0000 | 1200 W 110TH PL | Owned by City | - | RS-3 | 34 MORGAN PARK | Unverified | - |
| 25-16-500-005-0000 25-17-318-006-0000 | 334 W 104TH PL 1427 W 109TH ST | Owned by City Owned by City | - | RS-2 RS-3 | 34 ROSELAND 34 MORGAN PARK | Unverified Unverified | |
| 25-20-119-051-0000 | 1534 W 114TH PL | Owned by City Owned by City | - | RS-3 RS-2 | 34 MORGAN PARK | Unverified | |
| 25-17-334-046-0000 | 1217 W 110TH PL | Owned by City | - | RS-3 | 34 MORGAN PARK | Unverified | - |
| 25-28-102-041-0000 | 642 W 120TH ST | Owned by City | - | RT-4 | 34 WEST PULLMAN | Unverified | - |
| 25-28-128-014-0000 | 12239 S WALLACE ST | Owned by City | - | RS-3 | 34 WEST PULLMAN | Unverified | - |
| 25-21-216-022-0000 | 335 W 113TH ST | Owned by City | - | RS-3 | 34 ROSELAND | Unverified | - |
| 25-16-206-096-0000 25-20-200-018-0000 | 334 W 104TH PL 1117 W 111TH ST | Owned by City Owned by City | - | RS-2 C1-1 | 34 ROSELAND 34 MORGAN PARK | Partially Verified Unverified | |
| 25-28-105-006-0000 | 513 W 119TH ST | Owned by City | - | B1-1 | 34 WEST PULLMAN | Unverified | |
| 25-28-107-014-0000 | 11927 S EGGLESTON AVE | Owned by City | - | RS-3 | 34 WEST PULLMAN | Unverified | - |
| 25-16-402-014-0000 | 219 W 107TH PL | Owned by City | - | RS-2 | 34 ROSELAND | Unverified | - |
| 25-28-305-020-0000 | 12337 S PARNELL AVE | Owned by City | - | RS-3 | 34 WEST PULLMAN | Unverified | = |
| 25-28-112-004-0000 | 12009 S WALLACE ST | Owned by City | - | RS-3 | 34 WEST PULLMAN | Unverified | - |
| 25-21-406-016-0000 25-17-303-021-0000 | 11559 S PERRY AVE 10734 S LOOMIS ST | Owned by City Owned by City | - | RS-3 RS-3 | 34 WEST PULLMAN 34 MORGAN PARK | Unverified Partially Verified | - - |
| 25-28-126-013-0000 | 12241 S UNION AVE | Owned by City | - | RS-3 | 34 WEST PULLMAN | Unverified | - |
| | | | | | | | |

| 25-28-102-035-0000 | 11944 S LOWE AVE | Owned by City - | RS-3 | 34 WEST PULLMAN | Unverified | - |
|------------------------------------------|-------------------------------------------|------------------------------------|---------------|-------------------------------------------|--------------------------|---------------------------|
| 25-28-111-022-0000 | 603 W 120TH ST | Owned by City - | RT-4 | 34 WEST PULLMAN | Partially Verified | - |
| 25-21-417-024-0000 | 11726 S WENTWORTH AVE | Owned by City - | RS-3 | 34 WEST PULLMAN | Unverified | - |
| 25-21-401-006-0000 | 309 W 115TH ST | Owned by City - Owned by City - | RS-3 | 34 WEST PULLMAN | Unverified | - |
| 25-21-428-024-0000 25-28-201-002-0000 | 11824 S LAFAYETTE AVE 321 W 119TH ST | Owned by City - Owned by City - | RS-3 B1-1 | 34 WEST PULLMAN 34 WEST PULLMAN | Unverified Unverified | |
| 25-21-330-042-0000 | 642 W 119TH ST | Owned by City - | B1-1 | 34 WEST PULLMAN | Unverified | |
| 25-21-320-004-0000 | 11749 S HALSTED ST | Owned by City - | RS-2 | 34 WEST PULLMAN | Unverified | - |
| 25-28-111-008-0000 | 12021 S LOWE AVE | Owned by City - | RS-3 | 34 WEST PULLMAN | Unverified | - |
| 25-28-118-035-0000 | 12111 S UNION AVE | Owned by City - | RS-3 | 34 WEST PULLMAN | Unverified | - |
| 25-29-210-037-0000 | 12148 S HALSTED ST | Owned by City - | M1-1 | 34 WEST PULLMAN | Unverified | - |
| 25-21-424-035-0000 25-17-310-005-0000 | 244 W 119TH ST 10817 S BISHOP ST | Owned by City - Owned by City - | RS-3 RT-4 | 34 WEST PULLMAN 34 MORGAN PARK | Unverified Unverified | |
| 25-17-315-013-0000 | 1215 W 108TH PL | Owned by City - | RS-3 | 34 MORGAN PARK | Unverified | |
| 25-21-307-023-0000 | 508 W 116TH ST | Owned by City - | RS-2 | 34 WEST PULLMAN | Unverified | - |
| 25-16-415-010-0000 | 331 W 109TH ST | Owned by City - | RS-3 | 34 ROSELAND | Partially Verified | |
| 25-28-103-018-0000 | 11939 S LOWE AVE | Owned by City - | RS-3 | 34 WEST PULLMAN | Unverified | - |
| 25-21-421-034-0000 | 11626 S STATE ST | Owned by City - | RS-3 | 34 WEST PULLMAN | Unverified | - |
| 25-17-311-023-0000 | 10840 S LOOMIS ST | Owned by City - | POS-2 | 34 MORGAN PARK | Unverified | - |
| 13-34-415-020-0000 13-14-114-004-0000 | 1850 N PULASKI RD 4559 N PULASKI RD | Owned by City - Owned by City - | RS-3 B1-1 | 35 HERMOSA 35 ALBANY PARK | Unverified Unverified | |
| 13-26-408-025-0000 | 2631 N MILWAUKEE AVE | Owned by City - | B3-3 | 35 LOGAN SQUARE | Partially Verified | 9/10/1969 - |
| 13-14-114-005-0000 | 4555 N PULASKI RD | Owned by City - | B1-1 | 35 ALBANY PARK | Unverified | - |
| 13-14-114-001-0000 | 4561 N HARDING AVE | Owned by City - | RS-3 | 35 ALBANY PARK | Unverified | - |
| 13-26-217-058-0000 | 2900 N DAWSON AVE | Owned by City - | RS-3 | 35 AVONDALE | Partially Verified | 3/12/2029 - |
| 25-34-106-008-0000 | 3853 W FULLERTON AVE | Owned by City - | B3-1 | 35 LOGAN SQUARE | Unverified | - |
| 13-14-114-002-0000 13-26-217-061-0000 | 4555 N PULASKI RD 2846 N DAWSON AVE | Owned by City - Owned by City - | B1-1 RS-3 | 35 ALBANY PARK 35 AVONDALE | Unverified Unverified | - |
| 13-14-114-003-0000 | 4553 N PULASKI RD | Owned by City - | B1-1 | 35 ALBANY PARK | Unverified | |
| 13-14-118-051-0000 | 4542 N LAWNDALE AVE | Owned by City - | RS-2 | 35 ALBANY PARK | Partially Verified | 4/14/1981 - |
| 13-26-217-010-0000 | 2979 N WISNER AVE | Owned by City - | RS-3 | 35 AVONDALE | Unverified | |
| 13-35-212-010-0000 | 3545 W LYNDALE ST | Owned by City - | RS-3 | 35 LOGAN SQUARE | Partially Verified | - |
| 13-26-226-031-0000 | 2811 N KIMBALL AVE | Owned by City - | B1-3 | 35 AVONDALE | Partially Verified | - |
| 13-26-217-060-0000 | 2846 N DAWSON AVE | Owned by City - | RS-3 | 35 AVONDALE | Unverified | - |
| 13-26-217-059-0000 13-33-106-005-0000 | 2846 N DAWSON AVE 2249 N LOREL AVE | Owned by City - Owned by City - | RS-3 RS-3 | 35 AVONDALE 36 BELMONT CRAGIN | Unverified Verified | 9/16/2011 - |
| 13-32-104-005-0000 | 6147 W FULLERTON AVE | Owned by City - | B3-1 | 36 BELMONT CRAGIN | Unverified | - 5/10/2011 - |
| 13-33-223-044-0000 | 2046 N LEAMINGTON AVE | Owned by City - | RS-3 | 36 BELMONT CRAGIN | Unverified | _ |
| 16-11-302-038-0000 | 3842 W LAKE ST | Owned by City - | PMD 9 | 37 WEST GARFIELD PARK | Partially Verified | 7/17/1998 - |
| 16-03-429-032-0000 | 4122 W CHICAGO AVE | Owned by City - | C3-1 | 37 HUMBOLDT PARK | Unverified | - |
| 16-11-300-011-0000 | 349 N PULASKI RD | Owned by City - | PMD 9 | 37 WEST GARFIELD PARK | Verified | 7/17/1998 - |
| 16-11-300-014-0000 | 335 N PULASKI RD | Owned by City - Owned by City - | PMD 9 | 37 WEST GARFIELD PARK | Verified | 7/17/1998 - |
| 16-11-129-023-0000 16-11-129-017-0000 | 403 N AVERS AVE 417 N AVERS AVE | Owned by City - Owned by City - | RS-3 RS-3 | 37 HUMBOLDT PARK 37 HUMBOLDT PARK | Unverified Unverified | |
| 16-11-127-039-0000 | 426 N SPRINGFIELD AVE | Owned by City - | RS-3 | 37 HUMBOLDT PARK | Unverified | - |
| 16-11-129-036-0000 | 426 N HAMLIN AVE | Owned by City - | RT-4 | 37 HUMBOLDT PARK | Unverified | - |
| 16-11-129-034-0000 | 430 N HAMLIN AVE | Owned by City - | RT-4 | 37 HUMBOLDT PARK | Unverified | - |
| 16-11-127-011-0000 | 435 N HARDING AVE | Owned by City - | RS-3 | 37 HUMBOLDT PARK | Unverified | - |
| 16-11-112-003-0000 | 3853 W HURON ST | Owned by City - | RS-3 | 37 HUMBOLDT PARK | Unverified | - |
| 16-11-101-035-0000 16-11-110-030-0000 | 714 N SPRINGFIELD AVE 3938 W OHIO ST | Owned by City - Owned by City - | RS-3 RS-3 | 37 HUMBOLDT PARK 37 HUMBOLDT PARK | Unverified Unverified | |
| 16-11-112-045-0000 | 3842 W OHIO ST | Owned by City - | RS-3 | 37 HUMBOLDT PARK | Unverified | |
| 16-11-109-002-0000 | 3961 W ERIE ST | Owned by City - | RS-3 | 37 HUMBOLDT PARK | Unverified | - |
| 16-11-109-003-0000 | 3959 W ERIE ST | Owned by City - | RS-3 | 37 HUMBOLDT PARK | Unverified | - |
| 16-09-123-034-0000 | 424 N LOCKWOOD AVE | Owned by City - | RS-3 | 37 AUSTIN | Unverified | |
| 16-09-216-019-0000 | 515 N LARAMIE AVE | Owned by City - | RS-3 | 37 AUSTIN | Unverified | - |
| 16-04-324-004-0000 16-09-124-012-0000 | 843 N CENTRAL AVE 5241 W FERDINAND ST | Owned by City - Owned by City - | RS-3 RS-3 | 37 AUSTIN 37 AUSTIN | Verified Verified | 11/16/2005 - |
| 16-04-424-027-0000 | 5108 W CHICAGO AVE | Owned by City - Owned by City - | B3-1 | 37 AUSTIN | Verified | 6/20/1984 - 7/3/2017 - |
| 16-02-300-018-0000 | 1101 N PULASKI RD | Owned by City - | B3-1 | 37 HUMBOLDT PARK | Unverified | |
| 16-09-124-026-0000 | 5234 W KINZIE ST | Owned by City - | POS-2 | 37 AUSTIN | Partially Verified | 5/1/2003 - |
| 16-11-304-014-0000 | 3828 W LAKE ST | Owned by City - | B3-3 | 37 WEST GARFIELD PARK | Unverified | - |
| 16-11-302-033-0000 | 3858 W LAKE ST | Owned by City - | PMD 9 | 37 WEST GARFIELD PARK | Partially Verified | 7/7/1998 - |
| 16-11-109-005-0000 16-03-429-033-0000 | 3955 W ERIE ST 4120 W CHICAGO AVE | Owned by City - | RS-3 C3-1 | 37 HUMBOLDT PARK 37 HUMBOLDT PARK | Unverified Unverified | - |
| 16-11-112-012-0000 | 643 N SPRINGFIELD AVE | Owned by City - Owned by City - | RS-3 | 37 HUMBOLDT PARK | Unverified | |
| 16-11-127-046-0000 | 406 N SPRINGFIELD AVE | Owned by City - | RS-3 | 37 HUMBOLDT PARK | Unverified | |
| 16-11-127-038-0000 | 428 N SPRINGFIELD AVE | Owned by City - | RS-3 | 37 HUMBOLDT PARK | Unverified | |
| 16-11-128-006-0000 | 449 N SPRINGFIELD AVE | Owned by City - | RS-3 | 37 HUMBOLDT PARK | Unverified | - |
| 16-11-128-004-0000 | 3851 W FERDINAND ST | Owned by City - | RS-3 | 37 HUMBOLDT PARK | Unverified | - |
| 16-11-100-032-0000 | 722 N HARDING AVE | Owned by City - Owned by City - | RS-3 | 37 HUMBOLDT PARK | Unverified | - |
| 16-11-102-024-0000 16-11-112-048-0000 | 728 N AVERS AVE 3836 W OHIO ST | Owned by City - Owned by City - | RS-3 RS-3 | 37 HUMBOLDT PARK 37 HUMBOLDT PARK | Unverified Unverified | |
| 16-11-112-049-0000 | 3832 W OHIO ST | Owned by City - | RS-3 | 37 HUMBOLDT PARK | Partially Verified | 3/6/1986 - |
| 16-11-110-012-0000 | 3943 W ONTARIO ST | Owned by City - | RS-3 | 37 HUMBOLDT PARK | Unverified | |
| 16-09-211-019-0000 | 4907 W HURON ST | Owned by City - | RS-3 | 37 AUSTIN | Unverified | - |
| 16-09-221-014-0000 | 4823 W OHIO ST | Owned by City - | RS-3 | 37 AUSTIN | Unverified | - |
| 16-09-228-003-0000 16-02-302-008-0000 | 4953 W FERDINAND ST 3835 W DIVISION ST | Owned by City - | RS-3 | 37 AUSTIN | Unverified | - |
| 16-04-414-028-0000 | 1022 N CICERO AVE | Owned by City - Owned by City - | B3-1 C1-1 | 37 HUMBOLDT PARK 37 AUSTIN | Unverified Unverified | |
| 16-09-230-021-0000 | 4905 W HUBBARD ST | Owned by City - | RS-3 | 37 AUSTIN | Verified | 10/28/2011 - |
| 16-09-124-027-0000 | 5232 W KINZIE ST | Owned by City - | POS-2 | 37 AUSTIN | Partially Verified | 11/17/2000 - |
| 16-04-124-032-0000 | 5426 W POTOMAC AVE | Owned by City - | RS-3 | 37 AUSTIN | Verified | 9/21/2017 - |
| 16-11-302-035-0000 | 3852 W LAKE ST | Owned by City - | PMD 9 | 37 WEST GARFIELD PARK | Unverified | - |
| 16-11-126-026-0000 | 402 N HARDING AVE | Owned by City - | M1-1 | 37 HUMBOLDT PARK | Unverified | - |
| 16-11-129-018-0000 16-11-302-034-0000 | 415 N AVERS AVE 3854 W LAKE ST | Owned by City - Owned by City - | RS-3 PMD 9 | 37 HUMBOLDT PARK 37 WEST GARFIELD PARK | Unverified Unverified | |
| 16-11-300-041-0000 | 351 N PULASKI RD | Owned by City - | PMD 9 | 37 WEST GARFIELD PARK | Verified | 12/16/1998 - |
| 16-03-429-034-0000 | 4116 W CHICAGO AVE | Owned by City - | C3-1 | 37 HUMBOLDT PARK | Unverified | -,, |
| 16-11-109-007-0000 | 3951 W ERIE ST | Owned by City - | RS-3 | 37 HUMBOLDT PARK | Unverified | - |
| 16-11-127-024-0000 | 403 N HARDING AVE | Owned by City - | RS-3 | 37 HUMBOLDT PARK | Unverified | - |
| 16-11-126-022-0000 | 412 N HARDING AVE | Owned by City - | RS-3 | 37 HUMBOLDT PARK | Unverified | - |
| 16-11-111-022-0000 16-11-112-011-0000 | 656 N SPRINGFIELD AVE 3835 W HURON ST | Owned by City - Owned by City - | RS-3 RS-3 | 37 HUMBOLDT PARK 37 HUMBOLDT PARK | Unverified Unverified | - |
| 16-11-112-011-0000 | 716 N HARDING AVE | Owned by City - | RM-5 | 37 HUMBOLDT PARK | Partially Verified | 11/14/1989 - |
| 16-11-102-007-0000 | 739 N SPRINGFIELD AVE | Owned by City - | C1-1 | 37 HUMBOLDT PARK | Verified | 11/21/2000 - |
| 16-11-102-006-0000 | 741 N SPRINGFIELD AVE | Owned by City - | C1-1 | 37 HUMBOLDT PARK | Unverified | - |
| 16-11-110-028-0000 | 3942 W OHIO ST | Owned by City - | RS-3 | 37 HUMBOLDT PARK | Partially Verified | 6/29/1979 - |
| 16-11-112-021-0000 16-09-206-024-0000 | 621 N SPRINGFIELD AVE | Owned by City - | RS-3 | 37 HUMBOLDT PARK | Unverified | - |
| | 4952 W HURON ST | Owned by City - | RS-3 | 37 AUSTIN | Unverified | - |
| 16-09-220-044-0000 | 4900 W RACE AVE | Owned by City - | RS-3 | 37 AUSTIN | Unverified | _ |

6/27/2017

| 16-04-425-028-0000 | 5058 W CHICAGO AVE | Owned by City - | B3-1 | 37 AUSTIN | Unverified | |
|--------------------------------------------------------------------------------------------------------------------------------------------------------------------------------------------------------------------------------------------------------------------------------------------------------------------------------------------------------------------------------------------------------------------------------------------------------------------------------------------------------------------------------------------------------------------------------------------------------------------------------------------------------------------------------------------------------------------------------------------------------------------------------------------------------------------------------------------------------------------------------------------------------------------------------------------------------------------------------------------------------------------------------------------------------------------------------------------------------------------------------------------------------------------------------------------------------------------------------------------------------------------------------------------------------------------------------------------------------------------------------------------------------------------------------------------------------------------------------------------------------------------------------------------------------------------------------------------------------------------------------------------------------------------------------|--------------------------------------------------------------------------------------------------------------------------------------------------------------------------------------------------------------------------------------------------------------------------------------------------------------------------------------------------------------------------------------------------------------------------------------------------------------------------------------------------------------------------------------------------------------------------------------------------------------------------------------------------------------------------------------------------------------------------------------------------------------------------------------------------------------------------------------------------------------------------------------------------------------------------------------------------------------------------------------------------------------------------------------------------------------------------------------------------------------------------------------------------------------------------------------------------------------------------------------------------------------------------------------------------------------------------------------------------------------------------------------------------------------------------------------------------------------------------------------------------------------------------------------------------------------------------------------------------------------------------------------------------------------------------------------------------------------------------------------------------------------------------------------------------------------------------------------------------------------------------------------------------------------------------------------------------------------------------------------------------------------------------------------------------------------------------------------------------------------------------------|-----------------------------------------------------------------------------------------------------------------------------------------------------------------------------------------------------------------------------------------------------------------------------------------------------------------------------------------------------------------------------------------------------------------------------------------------------------------------------------------------------------------------------------------------------------------------------------------------------------------------------------------------------------------------------------------------------------------------------------------------------------------------------------------------------------------------------------------------------------------------------------------------------------------------------------------------------------------------------------------------------------------------------------------------------------------------------------------------------------------------------------------------------------------------------------------------------------------------------------------------------|------------------------------------------------------------------------------------------------|--------------------------------------------------------------------------------------------------------------------------------------------------------------------------------------------------------------------------------------------------------------------------------------------------------------------------------------------------------------------------------------------------------------------------------------------------------------------------------------------------------------------------------------------------------------------------------------------------------------------------------------------------------------------------------------------------------------------------------------------------------------------------------------------------------------------------------------------------------------------------------------------------------------------------------------------------------------------------------------------------------------------------------------------------------------------------------------------------------------------------------------------------------------------------------------------------------------------------------------------------------------------------------------------------------------------------------------------------------------------------------------------------------------------------------------------------------------------------------------------------------------------------------------------------------------------------------------------------------------------------------------------------------------------------------------------------------------------------------------------------------------------------------------------------------------------------------------------------------------------------------------------------------------------------------------------------------------------------------------------------------------------------------------------------------------------------------------------------------------------------------|----------------------------------------------------------------------------------------------------------------------------------------------------------------------------------------------------------------------------------------------------------------------------------------------------------------------------------------------------------------------------------------------------------------------------------------------------------------------------------------------------------------------------------------------------------------------------------------------------------------------------------------------------------------------------------------------------------------------------------------------------------------------------------------------------------------------------------------------------------------------------------------------------------------------------------------------------------------------------------------------------------------------------------------------------------------------------------------------------------------------------------------------------------------------------------------------------------------------------------------------------------------------------------------------------------------------------------------------------------------------------------------------------------------------------------------------------------------------------------------------------------------------------------------------------------------------------------------------------------------------------------------------------------------------------------------------------------------------------------------------------------------------------------------------------------------------------------------------------------------------------------------------------------------------------------------------------------------------------------|--------------------------------------------------------------------------------------------------------------------------------------------------------------------------------------------------------------------------------------------------------------------------------------------------------------------------------------------------------------------------------------------------------------------------------------------------------------------------------------------------------------------------------------------------------------------------------------------------------------------------------------------------------------------------------------------------------------------------------------------------------------------------------------------------------------------------------------------------------------------------------------------------------------------------------------------------------------------------------------------------------------------------------------------------------------------------------------------------------------------------------------------------------------------------------------------------------------------------------------------------------------------------------------------------------------------------------------------------------------------------------------------------------------------------------------------------------------------------------------------------------------------------------------------------------------------------------------------------------------------------------------------------------------------------------------------------------------------------------------------------------------------------------------------------------------------------------------------------------------------------------------------------------------------------------------------------------------------------------------------------------------------------------------------------------------------------------------------------------------------------------|
| 16-09-214-005-0000 | 4945 W ERIE ST | Owned by City - | RS-3 | 37 AUSTIN | Verified | 6/19/1997 - |
| 16-11-302-036-0000 | 3850 W LAKE ST | Owned by City - Owned by City - | PMD 9 | 37 WEST GARFIELD PARK | Unverified Unverified | |
| 16-11-120-032-0000 16-11-300-028-0000 | 3856 W FERDINAND ST 346 N HARDING AVE | Owned by City - Owned by City - | RS-3 PMD 9 | 37 HUMBOLDT PARK 37 WEST GARFIELD PARK | Verified | 12/4/1998 - |
| 16-11-109-008-0000 | 3949 W ERIE ST | Owned by City - | RS-3 | 37 HUMBOLDT PARK | Unverified | 12/4/1996 - |
| 16-11-127-043-0000 | 412 N SPRINGFIELD AVE | Owned by City - | RS-3 | 37 HUMBOLDT PARK | Unverified | |
| 16-11-129-013-0000 | 425 N AVERS AVE | Owned by City - | RS-3 | 37 HUMBOLDT PARK | Unverified | - |
| 16-11-128-005-0000 | 3849 W FERDINAND ST | Owned by City - | RS-3 | 37 HUMBOLDT PARK | Unverified | |
| 16-11-120-034-0000 | 3852 W FERDINAND ST | Owned by City - | RS-3 | 37 HUMBOLDT PARK | Unverified | |
| 16-11-120-030-0000 | 516 N AVERS AVE | Owned by City - | RS-3 | 37 HUMBOLDT PARK | Unverified | |
| 16-11-112-004-0000 | 3851 W HURON ST | Owned by City - | RS-3 | 37 HUMBOLDT PARK | Unverified | |
| 16-11-100-037-0000 | 710 N HARDING AVE | Owned by City - | RS-3 | 37 HUMBOLDT PARK | Unverified | - |
| 16-11-101-042-0000 | 3908 W HURON ST 3963 W ERIE ST | Owned by City - Owned by City - | RS-3 RS-3 | 37 HUMBOLDT PARK | Unverified | - |
| 16-11-109-001-0000 16-11-112-046-0000 | 3840 W OHIO ST | Owned by City - Owned by City - | RS-3 | 37 HUMBOLDT PARK 37 HUMBOLDT PARK | Unverified Partially Verified | 2/21/1985 - |
| 16-11-110-016-0000 | 3960 W ONTARIO ST | Owned by City - | RS-3 | 37 HUMBOLDT PARK | Partially Verified | 4/23/1987 - |
| 16-09-124-031-0000 | 5220 W KINZIE ST | Owned by City - | POS-2 | 37 AUSTIN | Verified | 9/23/1997 - |
| 16-02-327-009-0000 | 835 N SPRINGFIELD AVE | Owned by City - | RS-3 | 37 HUMBOLDT PARK | Unverified | |
| 16-02-327-044-0000 | 3854 W CHICAGO AVE | Owned by City - | B3-1 | 37 HUMBOLDT PARK | Verified | 12/27/2000 - |
| 16-09-212-042-0000 | 641 N LAMON AVE | Owned by City - | RS-3 | 37 AUSTIN | Unverified | |
| 16-02-311-021-0000 | 1054 N AVERS AVE | Owned by City - | RS-3 | 37 HUMBOLDT PARK | Unverified | - |
| 13-33-408-036-0000 | 5148 W BLOOMINGDALE AVE | Owned by City - | RS-3 | 37 AUSTIN | Partially Verified | 10/9/1998 - |
| 16-11-302-027-0000 | 324 N AVERS AVE | Owned by City - | RS-3 PMD 9 | 37 WEST GARFIELD PARK | Unverified Verified | 12/16/1009 |
| 16-11-300-001-0000 16-11-112-013-0000 | 379 N PULASKI RD 641 N SPRINGFIELD AVE | Owned by City - Owned by City - | RS-3 | 37 WEST GARFIELD PARK 37 HUMBOLDT PARK | Unverified | 12/16/1998 - |
| 16-11-304-001-0000 | 345 N AVERS AVE | Owned by City - | RS-3 | 37 WEST GARFIELD PARK | Verified | 6/28/1976 - |
| 16-11-300-024-0000 | 346 N HARDING AVE | Owned by City - | PMD 9 | 37 WEST GARFIELD PARK | Verified | 10/7/1998 - |
| 16-11-300-025-0000 | 346 N HARDING AVE | Owned by City - | PMD 9 | 37 WEST GARFIELD PARK | Verified | 8/2/7786 - |
| 16-11-300-040-0000 | 367 N PULASKI RD | Owned by City - | PMD 9 | 37 WEST GARFIELD PARK | Verified | 12/16/1998 - |
| 16-11-303-007-0000 | 373 N AVERS AVE | Owned by City - | RS-3 | 37 WEST GARFIELD PARK | Unverified | |
| 16-11-109-006-0000 | 3953 W ERIE ST | Owned by City - | RS-3 | 37 HUMBOLDT PARK | Verified | 3/12/1998 - |
| 16-11-108-017-0000 | 3958 W ERIE ST | Owned by City - | RS-3 | 37 HUMBOLDT PARK | Unverified | |
| 16-11-303-021-0000 | 378 N HAMLIN AVE 408 N SPRINGFIELD AVE | Owned by City - | RM-5 | 37 WEST GARFIELD PARK 37 HUMBOLDT PARK | Partially Verified Unverified | 2/18/1986 - |
| 16-11-127-045-0000 16-11-126-024-0000 | 408 N SPRINGFIELD AVE 409 N HARDING AVE | Owned by City - Owned by City - | RS-3 RS-3 | 37 HUMBOLDT PARK 37 HUMBOLDT PARK | Partially Verified | 11/17/2000 - |
| 16-11-127-013-0000 | 429 N HARDING AVE | Owned by City - | RS-3 | 37 HUMBOLDT PARK | Unverified | |
| 16-11-128-033-0000 | 434 N AVERS AVE | Owned by City - | RS-3 | 37 HUMBOLDT PARK | Unverified | |
| 16-11-120-033-0000 | 3854 W FERDINAND ST | Owned by City - | RS-3 | 37 HUMBOLDT PARK | Unverified | |
| 16-11-100-026-0000 | 740 N HARDING AVE | Owned by City - | RS-3 | 37 HUMBOLDT PARK | Verified | 5/14/2001 - |
| 16-11-111-042-0000 | 600 N SPRINGFIELD AVE | Owned by City - | RS-3 | 37 HUMBOLDT PARK | Partially Verified | 1/31/1975 - |
| 16-11-111-041-0000 | 602 N SPRINGFIELD AVE | Owned by City - | RS-3 | 37 HUMBOLDT PARK | Unverified | |
| 16-11-110-006-0000 16-11-110-007-0000 | 3955 W ONTARIO ST 3953 W ONTARIO ST | Owned by City - Owned by City - | RS-3 RS-3 | 37 HUMBOLDT PARK 37 HUMBOLDT PARK | Verified Unverified | 2/23/1995 - |
| 16-09-124-025-0000 | 5236 W KINZIE ST | Owned by City - | POS-2 | 37 AUSTIN | Partially Verified | 5/1/2003 - |
| 16-02-325-033-0000 | 820 N HARDING AVE | Owned by City - | RS-3 | 37 HUMBOLDT PARK | Unverified | |
| 16-09-207-031-0000 | 4816 W HURON ST | Owned by City - | RS-3 | 37 AUSTIN | Unverified | |
| 16-09-304-009-0000 | 339 N LOREL AVE | Owned by City - | RS-3 | 37 AUSTIN | Unverified | |
| 16-09-305-024-0000 | 300 N LATROBE AVE | Owned by City - | RS-3 | 37 AUSTIN | Unverified | |
| 16-04-414-027-0000 | 1024 N CICERO AVE | Owned by City - Owned by City - | C1-1 RS-3 | 37 AUSTIN | Unverified Unverified | - |
| 16-04-414-037-0000 | 4852 W AUGUSTA BLVD | | | | | |
| 16-09-124-023-0000 | 5242 W KINIZIE ST | | | 37 AUSTIN | | 5/1/2003 - |
| 16-09-124-023-0000 16-11-127-048-0000 | 5242 W KINZIE ST 402 N SPRINGFIELD AVE | Owned by City - | POS-2 | 37 AUSTIN | Partially Verified | 5/1/2003 - |
| 16-09-124-023-0000 16-11-127-048-0000 16-03-429-031-0000 | 5242 W KINZIE ST 402 N SPRINGFIELD AVE 4124 W CHICAGO AVE | Owned by City - Owned by City - | | | | 5/1/2003 - - |
| 16-11-127-048-0000 | 402 N SPRINGFIELD AVE | Owned by City - | POS-2 RS-3 | 37 AUSTIN 37 HUMBOLDT PARK | Partially Verified Unverified | - |
| 16-11-127-048-0000 16-03-429-031-0000 16-11-300-029-0000 16-11-302-009-0000 | 402 N SPRINGFIELD AVE 4124 W CHICAGO AVE 346 N HARDING AVE 370 N AVERS AVE | Owned by City - | POS-2 RS-3 C3-1 PMD 9 RS-3 | 37 AUSTIN 37 HUMBOLDT PARK 37 HUMBOLDT PARK 37 WEST GARFIELD PARK 37 WEST GARFIELD PARK | Partially Verified Unverified Unverified Verified Unverified | |
| 16-11-127-048-0000 16-03-429-031-0000 16-11-300-029-0000 16-11-302-009-0000 16-11-303-006-0000 | 402 N SPRINGFIELD AVE 4124 W CHICAGO AVE 346 N HARDING AVE 370 N AVERS AVE 375 N AVERS AVE | Owned by City - | POS-2 RS-3 C3-1 PMD 9 RS-3 RS-3 | 37 AUSTIN 37 HUMBOLDT PARK 37 HUMBOLDT PARK 37 WEST GARFIELD PARK 37 WEST GARFIELD PARK 37 WEST GARFIELD PARK | Partially Verified Unverified Unverified Verified Unverified Unverified | 12/1/1998 - |
| 16-11-127-048-0000 16-03-429-031-0000 16-11-300-029-0000 16-11-302-009-0000 16-11-303-006-0000 16-11-109-015-0000 | 402 N SPRINGFIELD AVE 4124 W CHICAGO AVE 346 N HARDING AVE 370 N AVERS AVE 375 N AVERS AVE 3935 W ERIE ST | Owned by City - | POS-2 RS-3 C3-1 PMD 9 RS-3 RS-3 | 37 AUSTIN 37 HUMBOLDT PARK 37 HUMBOLDT PARK 37 WEST GARFIELD PARK 37 WEST GARFIELD PARK 37 WEST GARFIELD PARK 37 HUMBOLDT PARK | Partially Verified Unverified Unverified Verified Unverified Unverified Unverified | |
| 16-11-127-048-0000 16-03-429-031-0000 16-11-300-029-0000 16-11-302-009-0000 16-11-303-006-0000 16-11-108-015-0000 | 402 N SPRINGFIELD AVE 4124 W CHICAGO AVE 346 N HARDING AVE 370 N AVERS AVE 375 N AVERS AVE 3935 W ERIE ST 3962 W ERIE ST | Owned by City - | POS-2 RS-3 C3-1 PMD 9 RS-3 RS-3 RS-3 | 37 AUSTIN 37 HUMBOLDT PARK 37 HUMBOLDT PARK 37 WEST GARFIELD PARK 37 WEST GARFIELD PARK 37 WEST GARFIELD PARK 37 HUMBOLDT PARK 37 HUMBOLDT PARK | Partially Verified Unverified Unverified Verified Unverified Unverified Unverified Unverified | 12/1/1998 - |
| 16-11-127-048-0000 16-03-429-031-0000 16-11-300-029-0000 16-11-303-009-0000 16-11-303-006-0000 16-11-108-015-0000 16-11-108-015-0000 16-11-108-016-0000 | 402 N SPRINGFIELD AVE 4124 W CHICAGO AVE 346 N HARDING AVE 370 N AVERS AVE 375 N AVERS AVE 3935 W ERIE ST | Owned by City - | POS-2 RS-3 C3-1 PMD 9 RS-3 RS-3 RS-3 RS-3 | 37 AUSTIN 37 HUMBOLDT PARK 37 HUMBOLDT PARK 37 WEST GARFIELD PARK 37 WEST GARFIELD PARK 37 WEST GARFIELD PARK 37 HUMBOLDT PARK | Partially Verified Unverified Unverified Verified Unverified Unverified Unverified Unverified Unverified | 12/1/1998 |
| 16-11-127-048-0000 16-03-429-031-0000 16-11-300-029-0000 16-11-302-009-0000 16-11-303-006-0000 16-11-108-015-0000 | 402 N SPRINGFIELD AVE 4124 W CHICAGO AVE 346 N HARDING AVE 370 N AVERS AVE 375 N AVERS AVE 3935 W ERIE ST 3962 W ERIE ST 3960 W ERIE ST | Owned by City - | POS-2 RS-3 C3-1 PMD 9 RS-3 RS-3 RS-3 | 37 AUSTIN 37 HUMBOLDT PARK 37 HUMBOLDT PARK 37 WEST GARFIELD PARK 37 WEST GARFIELD PARK 37 WEST GARFIELD PARK 37 HUMBOLDT PARK 37 HUMBOLDT PARK 37 HUMBOLDT PARK 37 HUMBOLDT PARK | Partially Verified Unverified Unverified Verified Unverified Unverified Unverified Unverified | 12/1/1998 |
| 16-11-127-048-0000 16-03-429-031-0000 16-11-300-029-0000 16-11-302-009-0000 16-11-303-006-0000 16-11-108-015-0000 16-11-108-016-0000 16-11-127-025-0000 | 402 N SPRINGFIELD AVE 4124 W CHICAGO AVE 346 N HARDING AVE 370 N AVERS AVE 375 N AVERS AVE 3935 W ERIE ST 3962 W ERIE ST 3960 W ERIE ST 401 N HARDING AVE | Owned by City - | POS-2 RS-3 C3-1 PMD 9 RS-3 RS-3 RS-3 RS-3 RS-3 RS-3 | 37 AUSTIN 37 HUMBOLDT PARK 37 HUMBOLDT PARK 37 WEST GARFIELD PARK 37 WEST GARFIELD PARK 37 WEST GARFIELD PARK 37 HUMBOLDT PARK 37 HUMBOLDT PARK 37 HUMBOLDT PARK 37 HUMBOLDT PARK | Partially Verified Unverified Unverified Verified Unverified Unverified Unverified Unverified Unverified Unverified Unverified Unverified | 12/1/1998 |
| 16-11-127-048-0000 16-03-429-031-0000 16-11-302-099-0000 16-11-302-009-0000 16-11-302-009-0000 16-11-108-015-0000 16-11-108-015-0000 16-11-127-025-0000 16-11-127-025-0000 16-11-127-047-0000 16-11-127-047-0000 16-11-127-019-0000 | 402 N SPRINGFIELD AVE 4124 W CHICAGO AVE 346 N HARDING AVE 370 N AVERS AVE 375 N AVERS AVE 3935 W ERIE ST 3962 W ERIE ST 3960 W ERIE ST 401 N HARDING AVE 404 N SPRINGFIELD AVE 410 N SPRINGFIELD AVE 417 N HARDING AVE | Owned by City - | POS-2 RS-3 C3-1 PMD 9 RS-3 RS-3 RS-3 RS-3 RS-3 RS-3 RS-3 RS-3 | 37 AUSTIN 37 HUMBOLDT PARK 37 HUMBOLDT PARK 37 WEST GARFIELD PARK 37 WEST GARFIELD PARK 37 WEST GARFIELD PARK 37 HUMBOLDT PARK | Partially Verified Unverified Unverified Verified Verified Unverified | 12/1/1998 |
| 16-11-127-048-0000 16-03-429-031-0000 16-11-300-029-0000 16-11-303-006-0000 16-11-303-006-0000 16-11-108-015-0000 16-11-108-015-0000 16-11-127-025-0000 16-11-127-047-0000 16-11-127-047-0000 16-11-127-044-0000 16-11-127-019-0000 16-11-127-019-0000 | 402 N SPRINGFIELD AVE 4124 W CHICAGO AVE 346 N HARDING AVE 370 N AVERS AVE 375 N AVERS AVE 375 N AVERS AVE 3935 W ERIE ST 3960 W ERIE ST 3960 W ERIE ST 401 N HARDING AVE 404 N SPRINGFIELD AVE 410 N SPRINGFIELD AVE 417 N HARDING AVE 436 N HARDING AVE | Owned by City - | POS-2 RS-3 C3-1 PMD 9 RS-3 RS-3 RS-3 RS-3 RS-3 RS-3 RS-3 RS-3 | 37 AUSTIN 37 HUMBOLDT PARK 37 HUMBOLDT PARK 37 WEST GARFIELD PARK 37 WEST GARFIELD PARK 37 WEST GARFIELD PARK 37 HUMBOLDT PARK | Partially Verified Unverified Unverified Verified Unverified | 12/1/1998 |
| 16-11-127-048-0000 16-03-429-031-0000 16-11-300-029-0000 16-11-303-006-0000 16-11-303-006-0000 16-11-108-015-0000 16-11-108-015-0000 16-11-127-025-0000 16-11-127-047-0000 16-11-127-047-0000 16-11-127-049-0000 16-11-129-032-0000 16-11-129-0010000 | 402 N SPRINGFIELD AVE 4124 W CHICAGO AVE 346 N HARDING AVE 370 N AVERS AVE 375 N AVERS AVE 3935 W ERIE ST 3962 W ERIE ST 3960 W ERIE ST 401 N HARDING AVE 404 N SPRINGFIELD AVE 410 N SPRINGFIELD AVE 417 N HARDING AVE 436 N HAMLIN AVE 461 N AVERS AVE | Owned by City - | POS-2 RS-3 C3-1 PMD 9 RS-3 RS-3 RS-3 RS-3 RS-3 RS-3 RS-3 RS-3 | 37 AUSTIN 37 HUMBOLDT PARK 37 HUMBOLDT PARK 37 WEST GARFIELD PARK 37 WEST GARFIELD PARK 37 WEST GARFIELD PARK 37 HUMBOLDT PARK | Partially Verified Unverified Unverified Verified Verified Unverified | 12/1/1998 |
| 16-11-127-048-0000 16-03-429-031-0000 16-11-302-099-0000 16-11-302-099-0000 16-11-302-099-0000 16-11-108-015-0000 16-11-108-015-0000 16-11-127-025-0000 16-11-127-047-0000 16-11-127-047-0000 16-11-127-019-0000 16-11-127-019-0000 16-11-129-019-0000 16-11-129-019-0000 16-11-129-019-0000 | 402 N SPRINGFIELD AVE 4124 W CHICAGO AVE 346 N HARDING AVE 370 N AVERS AVE 375 N AVERS AVE 3935 W ERIE ST 3962 W ERIE ST 3960 W ERIE ST 401 N HARDING AVE 404 N SPRINGFIELD AVE 410 N SPRINGFIELD AVE 417 N HARDING AVE 436 N HAMLIN AVE 458 N HAMLIN AVE 458 N HAMLIN AVE | Owned by City - | POS-2 RS-3 C3-1 PMD 9 RS-3 RS-3 RS-3 RS-3 RS-3 RS-3 RS-3 RS-3 | 37 AUSTIN 37 HUMBOLDT PARK 37 HUMBOLDT PARK 37 WEST GARFIELD PARK 37 WEST GARFIELD PARK 37 WEST GARFIELD PARK 37 HUMBOLDT PARK | Partially Verified Unverified Unverified Verified Verified Unverified | 12/1/1998 |
| 16-11-127-048-0000 16-03-429-031-0000 16-11-300-029-0000 16-11-303-006-0000 16-11-303-006-0000 16-11-1303-006-0000 16-11-108-015-0000 16-11-108-016-0000 16-11-127-047-0000 16-11-127-047-0000 16-11-127-044-0000 16-11-129-0000 16-11-129-0000 16-11-129-00000 16-11-129-001-00000 16-11-129-001-00000 16-11-129-001-00000 16-11-129-001-00000 | 402 N SPRINGFIELD AVE 4124 W CHICAGO AVE 346 N HARDING AVE 370 N AVERS AVE 375 N AVERS AVE 375 N AVERS AVE 3935 W ERIE ST 3960 W ERIE ST 3960 W ERIE ST 401 N HARDING AVE 404 N SPRINGFIELD AVE 410 N SPRINGFIELD AVE 417 N HARDING AVE 436 N HARDING AVE 446 N HARDING AVE 458 N HARDING AVE 458 N HARMIN AVE 518 N AVERS AVE | Owned by City - | POS-2 RS-3 C3-1 PMD 9 RS-3 RS-3 RS-3 RS-3 RS-3 RS-3 RS-3 RS-3 | 37 AUSTIN 37 HUMBOLDT PARK 37 HUMBOLDT PARK 37 WEST GARFIELD PARK 37 WEST GARFIELD PARK 37 WEST GARFIELD PARK 37 HUMBOLDT PARK | Partially Verified Unverified Verified Verified Unverified | 12/1/1998 - 12/1/1998 - 12/1/1998 - 12/1/1998 - 12/1/1998 - 12/1/1998 - 12/1/1998 - 12/1/1998 - 12/1/1998 - 12/1/1998 - 12/1/1998 - 12/1/1998 - 12/1/1998 - 12/1/1998 - 12/1/1998 - 12/1/1998 - 12/1/1998 - 12/1/1998 - 12/1/1998 - 12/1/1998 - 12/1/1998 - 12/1/1998 - 12/1/1998 - 12/1/1998 - 12/1/1998 - 12/1/1998 - 12/1/1998 - 12/1/1998 - 12/1/1998 - 12/1/1998 - 12/1/1998 - 12/1/1998 - 12/1/1998 - 12/1/1998 - 12/1/1998 - 12/1/1998 - 12/1/1998 - 12/1/1998 - 12/1/1998 - 12/1/1998 - 12/1/1998 - 12/1/1998 - 12/1/1998 - 12/1/1998 - 12/1/1998 - 12/1/1998 - 12/1/1998 - 12/1/1998 - 12/1/1998 - 12/1/1998 - 12/1/1998 - 12/1/1998 - 12/1/1998 - 12/1/1998 - 12/1/1998 - 12/1/1998 - 12/1/1998 - 12/1/1998 - 12/1/1998 - 12/1/1998 - 12/1/1998 - 12/1/1998 - 12/1/1998 - 12/1/1998 - 12/1/1998 - 12/1/1998 - 12/1/1998 - 12/1/1998 - 12/1/1998 - 12/1/1998 - 12/1/1998 - 12/1/1998 - 12/1/1998 - 12/1/1998 - 12/1/1998 - 12/1/1998 - 12/1/1998 - 12/1/1998 - 12/1/1998 - 12/1/1998 - 12/1/1998 - 12/1/1998 - 12/1/1998 - 12/1/1998 - 12/1/1998 - 12/1/1998 - 12/1/1998 - 12/1/1998 - 12/1/1998 - 12/1/1998 - 12/1/1998 - 12/1/1998 - 12/1/1998 - 12/1/1998 - 12/1/1998 - 12/1/1998 - 12/1/1998 - 12/1/1998 - 12/1/1998 - 12/1/1998 - 12/1/1998 - 12/1/1998 - 12/1/1998 - 12/1/1998 - 12/1/1998 - 12/1/1998 - 12/1/1998 - 12/1/1998 - 12/1/1998 - 12/1/1998 - 12/1/1998 - 12/1/1998 - 12/1/1998 - 12/1/1998 - 12/1/1998 - 12/1/1998 - 12/1/1998 - 12/1/1998 - 12/1/1998 - 12/1/1998 - 12/1/1998 - 12/1/1998 - 12/1/1998 - 12/1/1998 - 12/1/1998 - 12/1/1998 - 12/1/1998 - 12/1/1998 - 12/1/1998 - 12/1/1998 - 12/1/1998 - 12/1/1998 - 12/1/1998 - 12/1/1998 - 12/1/1998 - 12/1/1998 - 12/1/1998 - 12/1/1998 - 12/1/1998 - 12/1/1998 - 12/1/1998 - 12/1/1998 - 12/1/1998 - 12/1/1998 - 12/1/1998 - 12/1/1998 - 12/1/1998 - 12/1/1998 - 12/1/1998 - 12/1/1998 - 12/1/1998 - 12/1/1998 - 12/1/1998 - 12/1/1998 - 12/1/1998 - 12/1/1998 - 12/1/1998 - 12/1/1998 - 12/1/1998 - 12/1/1998 - 12/1/1998 - 12/1/1998 - 12/1/1998 - 12/1/1998 - 12/1/1998 - 12/1/1998 - 12/1/1998 - 12/1/1998 - 12/1/1998 - 12/1/1998 - 12/1/1 |
| 16-11-127-048-0000 16-03-429-031-0000 16-11-300-029-0000 16-11-303-006-0000 16-11-303-006-0000 16-11-108-015-0000 16-11-108-015-0000 16-11-127-027-0000 16-11-127-047-0000 16-11-127-047-0000 16-11-127-019-0000 16-11-129-01 | 402 N SPRINGFIELD AVE 4124 W CHICAGO AVE 346 N HARDING AVE 370 N AVERS AVE 375 N AVERS AVE 3935 W ERIE ST 3962 W ERIE ST 3960 W ERIE ST 401 N HARDING AVE 404 N SPRINGFIELD AVE 410 N SPRINGFIELD AVE 417 N HARDING AVE 436 N HAMLIN AVE 458 N HAMLIN AVE 458 N HAMLIN AVE | Owned by City - | POS-2 RS-3 C3-1 PMD 9 RS-3 RS-3 RS-3 RS-3 RS-3 RS-3 RS-3 RS-3 | 37 AUSTIN 37 HUMBOLDT PARK 37 HUMBOLDT PARK 37 WEST GARFIELD PARK 37 WEST GARFIELD PARK 37 WEST GARFIELD PARK 37 HUMBOLDT PARK | Partially Verified Unverified Unverified Verified Verified Unverified | 12/1/1998 |
| 16-11-127-048-0000 16-03-429-031-0000 16-11-300-029-0000 16-11-303-006-0000 16-11-303-006-0000 16-11-1303-006-0000 16-11-108-015-0000 16-11-108-016-0000 16-11-127-047-0000 16-11-127-047-0000 16-11-127-044-0000 16-11-129-0000 16-11-129-0000 16-11-129-00000 16-11-129-001-00000 16-11-129-001-00000 16-11-129-001-00000 16-11-129-001-00000 | 402 N SPRINGFIELD AVE 4124 W CHICAGO AVE 346 N HARDING AVE 370 N AVERS AVE 375 N AVERS AVE 3935 W ERIE ST 3962 W ERIE ST 3960 W ERIE ST 401 N HARDING AVE 404 N SPRINGFIELD AVE 410 N SPRINGFIELD AVE 417 N HARDING AVE 426 N HARDING AVE 436 N HARDING AVE 458 N HARDING AVE | Owned by City - | POS-2 RS-3 C3-1 PMD 9 RS-3 RS-3 RS-3 RS-3 RS-3 RS-3 RS-3 RS-3 | 37 AUSTIN 37 HUMBOLDT PARK 37 HUMBOLDT PARK 37 WEST GARFIELD PARK 37 WEST GARFIELD PARK 37 WEST GARFIELD PARK 37 HUMBOLDT PARK | Partially Verified Unverified Unverified Verified Verified Unverified | 12/1/1998 12/1/1998 |
| 16-11-127-048-0000 16-03-429-031-0000 16-11-300-029-0000 16-11-302-009-0000 16-11-302-009-0000 16-11-108-015-0000 16-11-108-015-0000 16-11-127-025-0000 16-11-127-025-0000 16-11-127-047-0000 16-11-127-049-0000 16-11-129-032-0000 16-11-129-0000 16-11-129-0000 16-11-129-0000 16-11-129-0000 16-11-109-0000 16-11-109-00000 16-11-109-00000 16-11-101-00000 16-11-101-00000 16-11-101-000000 | 402 N SPRINGFIELD AVE 4124 W CHICAGO AVE 336 N HARDING AVE 370 N AVERS AVE 375 N AVERS AVE 3935 W ERIE ST 3962 W ERIE ST 3960 W ERIE ST 401 N HARDING AVE 404 N SPRINGFIELD AVE 410 N SPRINGFIELD AVE 410 N SPRINGFIELD AVE 417 N HARDING AVE 436 N HAMLIN AVE 458 N HAMLIN AVE 518 N AVERS AVE 3918 W HURON ST 3910 W HURON ST | Owned by City - | POS-2 RS-3 C3-1 PMD 9 RS-3 RS-3 RS-3 RS-3 RS-3 RS-3 RS-3 RS-3 | 37 AUSTIN 37 HUMBOLDT PARK 37 HUMBOLDT PARK 37 WEST GARFIELD PARK 37 WEST GARFIELD PARK 37 WEST GARFIELD PARK 37 HUMBOLDT PARK | Partially Verified Unverified Unverified Verified Verified Unverified | 12/1/1998 |
| 16-11-127-048-0000 16-03-429-031-0000 16-11-300-029-0000 16-11-302-009-0000 16-11-302-009-0000 16-11-108-015-0000 16-11-108-015-0000 16-11-127-025-0000 16-11-127-025-0000 16-11-127-047-0000 16-11-127-047-0000 16-11-127-019-0000 16-11-129-032-0000 16-11-129-024-0000 16-11-129-024-0000 16-11-120-019-0000 16-11-101-038-0000 16-11-101-038-0000 16-11-110-041-0000 16-11-111-041-0000 16-11-111-041-0000 16-11-111-010-0000 16-11-111-010-0000 | 402 N SPRINGFIELD AVE 4124 W CHICAGO AVE 336 N HARDING AVE 370 N AVERS AVE 375 N AVERS AVE 3935 W ERIE ST 3962 W ERIE ST 3960 W ERIE ST 401 N HARDING AVE 404 N SPRINGFIELD AVE 410 N SPRINGFIELD AVE 410 N SPRINGFIELD AVE 417 N HARDING AVE 436 N HAMLIN AVE 436 N HAMLIN AVE 4518 N AVERS AVE 3918 W HURON ST 3910 W HURON ST 3844 W OHIO ST 3947 W ONTARIO ST | Owned by City - | POS-2 RS-3 C3-1 PMD 9 RS-3 RS-3 RS-3 RS-3 RS-3 RS-3 RS-3 RS-3 | 37 AUSTIN 37 HUMBOLDT PARK 37 HUMBOLDT PARK 37 WEST GARFIELD PARK 37 WEST GARFIELD PARK 37 WEST GARFIELD PARK 37 HUMBOLDT PARK | Partially Verified Unverified Verified Verified Verified Unverified | 12/1/1998 - 12/1/1998 - 12/1/1998 - 12/1/1998 - 12/1/1998 - 12/1/1998 - 12/1/1998 - 12/1/1998 - 12/1/1998 - 12/1/1998 - 12/1/1998 - 12/1/1998 - 12/1/1998 - 12/1/1998 - 12/1/1998 - 12/1/1998 - 12/1/1998 - 12/1/1998 - 12/1/1998 - 12/1/1998 - 12/1/1998 - 12/1/1998 - 12/1/1998 - 12/1/1998 - 12/1/1998 - 12/1/1998 - 12/1/1998 - 12/1/1998 - 12/1/1998 - 12/1/1998 - 12/1/1998 - 12/1/1998 - 12/1/1998 - 12/1/1998 - 12/1/1998 - 12/1/1998 - 12/1/1998 - 12/1/1998 - 12/1/1998 - 12/1/1998 - 12/1/1998 - 12/1/1998 - 12/1/1998 - 12/1/1998 - 12/1/1998 - 12/1/1998 - 12/1/1998 - 12/1/1998 - 12/1/1998 - 12/1/1998 - 12/1/1998 - 12/1/1998 - 12/1/1998 - 12/1/1998 - 12/1/1998 - 12/1/1998 - 12/1/1998 - 12/1/1998 - 12/1/1998 - 12/1/1998 - 12/1/1998 - 12/1/1998 - 12/1/1998 - 12/1/1998 - 12/1/1998 - 12/1/1998 - 12/1/1998 - 12/1/1998 - 12/1/1998 - 12/1/1998 - 12/1/1998 - 12/1/1998 - 12/1/1998 - 12/1/1998 - 12/1/1998 - 12/1/1998 - 12/1/1998 - 12/1/1998 - 12/1/1998 - 12/1/1998 - 12/1/1998 - 12/1/1998 - 12/1/1998 - 12/1/1998 - 12/1/1998 - 12/1/1998 - 12/1/1998 - 12/1/1998 - 12/1/1998 - 12/1/1998 - 12/1/1998 - 12/1/1998 - 12/1/1998 - 12/1/1998 - 12/1/1998 - 12/1/1998 - 12/1/1998 - 12/1/1998 - 12/1/1998 - 12/1/1998 - 12/1/1998 - 12/1/1998 - 12/1/1998 - 12/1/1998 - 12/1/1998 - 12/1/1998 - 12/1/1998 - 12/1/1998 - 12/1/1998 - 12/1/1998 - 12/1/1998 - 12/1/1998 - 12/1/1998 - 12/1/1998 - 12/1/1998 - 12/1/1998 - 12/1/1998 - 12/1/1998 - 12/1/1998 - 12/1/1998 - 12/1/1998 - 12/1/1998 - 12/1/1998 - 12/1/1998 - 12/1/1998 - 12/1/1998 - 12/1/1998 - 12/1/1998 - 12/1/1998 - 12/1/1998 - 12/1/1998 - 12/1/1998 - 12/1/1998 - 12/1/1998 - 12/1/1998 - 12/1/1998 - 12/1/1998 - 12/1/1998 - 12/1/1998 - 12/1/1998 - 12/1/1998 - 12/1/1998 - 12/1/1998 - 12/1/1998 - 12/1/1998 - 12/1/1998 - 12/1/1998 - 12/1/1998 - 12/1/1998 - 12/1/1998 - 12/1/1998 - 12/1/1998 - 12/1/1998 - 12/1/1998 - 12/1/1998 - 12/1/1998 - 12/1/1998 - 12/1/1998 - 12/1/1998 - 12/1/1998 - 12/1/1998 - 12/1/1998 - 12/1/1998 - 12/1/1998 - 12/1/1998 - 12/1/1998 - 12/1/1998 - 12/1/1998 - 12/1/1998 - 12/1/1998 - 12/1/1 |
| 16-11-127-048-0000 16-03-429-031-0000 16-11-300-029-0000 16-11-303-006-0000 16-11-303-006-0000 16-11-1303-006-0000 16-11-108-015-0000 16-11-108-016-0000 16-11-127-047-0000 16-11-127-047-0000 16-11-127-044-0000 16-11-129-010-0000 16-11-129-010-0000 16-11-129-010-0000 16-11-101-041-0000 16-11-1101-041-0000 16-11-1101-041-0000 16-11-1101-041-0000 16-11-1101-0000 16-11-1101-0000 16-11-1100000 16-11-1100000 16-11-110-0000 16-11-110-0000 | 402 N SPRINGFIELD AVE 4124 W CHICAGO AVE 336 N HARDING AVE 370 N AVERS AVE 375 N AVERS AVE 375 N AVERS AVE 3935 W ERIE ST 3960 W ERIE ST 3960 W ERIE ST 401 N HARDING AVE 404 N SPRINGFIELD AVE 410 N SPRINGFIELD AVE 417 N HARDING AVE 436 N HARDING AVE 436 N HARDING AVE 451 N AVERS AVE 458 N HARMIN AVE 518 N AVERS AVE 3918 W HURON ST 3907 W ONTARIO ST 3947 W ONTARIO ST 3937 W ONTARIO ST 3937 W ONTARIO ST 3916 N HARDING AVE | Owned by City - | POS-2 RS-3 C3-1 PMD 9 RS-3 RS-3 RS-3 RS-3 RS-3 RS-3 RS-3 RS-3 | 37 AUSTIN 37 HUMBOLDT PARK 37 HUMBOLDT PARK 37 WEST GARFIELD PARK 37 WEST GARFIELD PARK 37 WEST GARFIELD PARK 37 HUMBOLDT PARK | Partially Verified Unverified Unverified Verified Unverified | 12/1/1998 - 12/1/1998 - 12/1/1998 - 12/1/1998 - 12/1/1998 - 12/1/1998 - 12/1/1998 - 12/1/1998 - 12/1/1998 - 12/1/1998 - 12/1/1998 - 12/1/1998 - 12/1/1998 - 12/1/1998 - 12/1/1998 - 12/1/1998 - 12/1/1998 - 12/1/1998 - 12/1/1998 - 12/1/1998 - 12/1/1998 - 12/1/1998 - 12/1/1998 - 12/1/1998 - 12/1/1998 - 12/1/1998 - 12/1/1998 - 12/1/1998 - 12/1/1998 - 12/1/1998 - 12/1/1998 - 12/1/1998 - 12/1/1998 - 12/1/1998 - 12/1/1998 - 12/1/1998 - 12/1/1998 - 12/1/1998 - 12/1/1998 - 12/1/1998 - 12/1/1998 - 12/1/1998 - 12/1/1998 - 12/1/1998 - 12/1/1998 - 12/1/1998 - 12/1/1998 - 12/1/1998 - 12/1/1998 - 12/1/1998 - 12/1/1998 - 12/1/1998 - 12/1/1998 - 12/1/1998 - 12/1/1998 - 12/1/1998 - 12/1/1998 - 12/1/1998 - 12/1/1998 - 12/1/1998 - 12/1/1998 - 12/1/1998 - 12/1/1998 - 12/1/1998 - 12/1/1998 - 12/1/1998 - 12/1/1998 - 12/1/1998 - 12/1/1998 - 12/1/1998 - 12/1/1998 - 12/1/1998 - 12/1/1998 - 12/1/1998 - 12/1/1998 - 12/1/1998 - 12/1/1998 - 12/1/1998 - 12/1/1998 - 12/1/1998 - 12/1/1998 - 12/1/1998 - 12/1/1998 - 12/1/1998 - 12/1/1998 - 12/1/1998 - 12/1/1998 - 12/1/1998 - 12/1/1998 - 12/1/1998 - 12/1/1998 - 12/1/1998 - 12/1/1998 - 12/1/1998 - 12/1/1998 - 12/1/1998 - 12/1/1998 - 12/1/1998 - 12/1/1998 - 12/1/1998 - 12/1/1998 - 12/1/1998 - 12/1/1998 - 12/1/1998 - 12/1/1998 - 12/1/1998 - 12/1/1998 - 12/1/1998 - 12/1/1998 - 12/1/1998 - 12/1/1998 - 12/1/1998 - 12/1/1998 - 12/1/1998 - 12/1/1998 - 12/1/1998 - 12/1/1998 - 12/1/1998 - 12/1/1998 - 12/1/1998 - 12/1/1998 - 12/1/1998 - 12/1/1998 - 12/1/1998 - 12/1/1998 - 12/1/1998 - 12/1/1998 - 12/1/1998 - 12/1/1998 - 12/1/1998 - 12/1/1998 - 12/1/1998 - 12/1/1998 - 12/1/1998 - 12/1/1998 - 12/1/1998 - 12/1/1998 - 12/1/1998 - 12/1/1998 - 12/1/1998 - 12/1/1998 - 12/1/1998 - 12/1/1998 - 12/1/1998 - 12/1/1998 - 12/1/1998 - 12/1/1998 - 12/1/1998 - 12/1/1998 - 12/1/1998 - 12/1/1998 - 12/1/1998 - 12/1/1998 - 12/1/1998 - 12/1/1998 - 12/1/1998 - 12/1/1998 - 12/1/1998 - 12/1/1998 - 12/1/1998 - 12/1/1998 - 12/1/1998 - 12/1/1998 - 12/1/1998 - 12/1/1998 - 12/1/1998 - 12/1/1998 - 12/1/1998 - 12/1/1998 - 12/1/1998 - 12/1/1 |
| 16-11-127-048-0000 16-03-429-031-0000 16-13-300-029-0000 16-11-302-009-0000 16-11-302-009-0000 16-11-108-015-0000 16-11-108-015-0000 16-11-127-025-0000 16-11-127-025-0000 16-11-127-044-0000 16-11-127-019-0000 16-11-127-019-0000 16-11-129-032-0000 16-11-129-032-0000 16-11-129-032-0000 16-11-139-032-0000 16-11-1101-041-0000 16-11-1101-041-0000 16-11-110-010-0000 16-11-110-010-0000 16-11-110-010-0000 16-11-110-010-0000 16-11-110-010-0000 16-03-202-014-0000 16-03-202-014-0000 | 402 N SPRINGFIELD AVE 4124 W CHICAGO AVE 336 N HARDING AVE 370 N AVERS AVE 375 N AVERS AVE 3935 W ERIE ST 3962 W ERIE ST 3960 W ERIE ST 401 N HARDING AVE 404 N SPRINGFIELD AVE 410 N SPRINGFIELD AVE 417 N HARDING AVE 436 N HAMLIN AVE 451 N AVERS AVE 458 N HAMLIN AVE 518 N AVERS AVE 3918 W HURON ST 3910 W HURON ST 3947 W ONTARIO ST 3937 W ONTARIO ST | Owned by City - | POS-2 RS-3 C3-1 PMD 9 RS-3 RS-3 RS-3 RS-3 RS-3 RS-3 RS-3 RS-3 | 37 AUSTIN 37 HUMBOLDT PARK 37 HUMBOLDT PARK 37 WEST GARFIELD PARK 37 WEST GARFIELD PARK 37 WEST GARFIELD PARK 37 HUMBOLDT PARK | Partially Verified Unverified Verified Verified Unverified | 12/1/1998 |
| 16-11-127-048-0000 16-03-429-031-0000 16-11-300-029-0000 16-11-302-009-0000 16-11-302-009-0000 16-11-302-009-0000 16-11-108-015-0000 16-11-108-015-0000 16-11-127-025-0000 16-11-127-025-0000 16-11-127-047-0000 16-11-127-019-0000 16-11-129-032-0000 16-11-129-032-0000 16-11-129-00000 16-11-129-00000 16-11-110-00000 16-11-110-010000 16-11-110-010000 16-11-110-010000 16-11-110-010000 16-11-110-010000 16-11-110-010000 16-11-110-010000 16-11-110-0100000 16-11-110-0100000 16-11-110-0100000 16-01-010-0100000 16-01-010-010000000000 | 402 N SPRINGFIELD AVE 4124 W CHICAGO AVE 336 N HARDING AVE 370 N AVERS AVE 375 N AVERS AVE 3935 W ERIE ST 3962 W ERIE ST 3960 W ERIE ST 401 N HARDING AVE 404 N SPRINGFIELD AVE 410 N SPRINGFIELD AVE 410 N SPRINGFIELD AVE 410 N SPRINGFIELD AVE 417 N HARDING AVE 436 N HAMLIN AVE 436 N HAMLIN AVE 4518 N AVERS AVE 3918 W HURON ST 3910 W HURON ST 3844 W OHIO ST 3937 W ONTARIO ST 916 N HARDING AVE 5025 W CHICAGO AVE 4946 W OHIO ST | Owned by City - | POS-2 RS-3 C3-1 PMD 9 RS-3 RS-3 RS-3 RS-3 RS-3 RS-3 RS-3 RS-3 | 37 AUSTIN 37 HUMBOLDT PARK 37 HUMBOLDT PARK 37 WEST GARFIELD PARK 37 WEST GARFIELD PARK 37 WEST GARFIELD PARK 38 HUMBOLDT PARK 37 HUMBOLDT PARK | Partially Verified Unverified Verified Verified Verified Unverified | 12/1/1998 - 12/1/1998 - 12/1/1998 - 12/1/1998 - 12/1/1998 - 12/1/1998 - 12/1/1998 - 12/1/1998 - 12/1/1998 - 12/1/1998 - 12/1/1998 - 12/1/1998 - 12/1/1998 - 12/1/1998 - 12/1/1998 - 12/1/1998 - 12/1/1998 - 12/1/1998 - 12/1/1998 - 12/1/1998 - 12/1/1998 - 12/1/1998 - 12/1/1998 - 12/1/1998 - 12/1/1998 - 12/1/1998 - 12/1/1998 - 12/1/1998 - 12/1/1998 - 12/1/1998 - 12/1/1998 - 12/1/1998 - 12/1/1998 - 12/1/1998 - 12/1/1998 - 12/1/1998 - 12/1/1998 - 12/1/1998 - 12/1/1998 - 12/1/1998 - 12/1/1998 - 12/1/1998 - 12/1/1998 - 12/1/1998 - 12/1/1998 - 12/1/1998 - 12/1/1998 - 12/1/1998 - 12/1/1998 - 12/1/1998 - 12/1/1998 - 12/1/1998 - 12/1/1998 - 12/1/1998 - 12/1/1998 - 12/1/1998 - 12/1/1998 - 12/1/1998 - 12/1/1998 - 12/1/1998 - 12/1/1998 - 12/1/1998 - 12/1/1998 - 12/1/1998 - 12/1/1998 - 12/1/1998 - 12/1/1998 - 12/1/1998 - 12/1/1998 - 12/1/1998 - 12/1/1998 - 12/1/1998 - 12/1/1998 - 12/1/1998 - 12/1/1998 - 12/1/1998 - 12/1/1998 - 12/1/1998 - 12/1/1998 - 12/1/1998 - 12/1/1998 - 12/1/1998 - 12/1/1998 - 12/1/1998 - 12/1/1998 - 12/1/1998 - 12/1/1998 - 12/1/1998 - 12/1/1998 - 12/1/1998 - 12/1/1998 - 12/1/1998 - 12/1/1998 - 12/1/1998 - 12/1/1998 - 12/1/1998 - 12/1/1998 - 12/1/1998 - 12/1/1998 - 12/1/1998 - 12/1/1998 - 12/1/1998 - 12/1/1998 - 12/1/1998 - 12/1/1998 - 12/1/1998 - 12/1/1998 - 12/1/1998 - 12/1/1998 - 12/1/1998 - 12/1/1998 - 12/1/1998 - 12/1/1998 - 12/1/1998 - 12/1/1998 - 12/1/1998 - 12/1/1998 - 12/1/1998 - 12/1/1998 - 12/1/1998 - 12/1/1998 - 12/1/1998 - 12/1/1998 - 12/1/1998 - 12/1/1998 - 12/1/1998 - 12/1/1998 - 12/1/1998 - 12/1/1998 - 12/1/1998 - 12/1/1998 - 12/1/1998 - 12/1/1998 - 12/1/1998 - 12/1/1998 - 12/1/1998 - 12/1/1998 - 12/1/1998 - 12/1/1998 - 12/1/1998 - 12/1/1998 - 12/1/1998 - 12/1/1998 - 12/1/1998 - 12/1/1998 - 12/1/1998 - 12/1/1998 - 12/1/1998 - 12/1/1998 - 12/1/1998 - 12/1/1998 - 12/1/1998 - 12/1/1998 - 12/1/1998 - 12/1/1998 - 12/1/1998 - 12/1/1998 - 12/1/1998 - 12/1/1998 - 12/1/1998 - 12/1/1998 - 12/1/1998 - 12/1/1998 - 12/1/1998 - 12/1/1998 - 12/1/1998 - 12/1/1998 - 12/1/1998 - 12/1/1998 - 12/1/1998 - 12/1/1 |
| 16-11-127-048-0000 16-03-429-031-0000 16-11-300-029-0000 16-11-303-006-0000 16-11-303-006-0000 16-11-303-006-0000 16-11-108-015-0000 16-11-108-016-0000 16-11-127-047-0000 16-11-127-047-0000 16-11-127-044-0000 16-11-129-0000 16-11-129-0000 16-11-129-00000 16-11-129-010-0000 16-11-101-010-0000 16-11-101-010-0000 16-11-1101-010-0000 16-11-1101-010-0000 16-11-1101-010-0000 16-11-1101-0000 16-11-1101-0000 16-11-1101-0000 16-11-1101-0000 16-11-1101-0000 16-11-1101-0000 16-11-1101-0000 16-11-1101-0000 16-11-1101-0000 16-02-317-040-0000 16-09-304-008-0000 | 402 N SPRINGFIELD AVE 4124 W CHICAGO AVE 336 N HARDING AVE 370 N AVERS AVE 375 N AVERS AVE 375 N AVERS AVE 3935 W ERIE ST 3960 W ERIE ST 3960 W ERIE ST 401 N HARDING AVE 404 N SPRINGFIELD AVE 410 N SPRINGFIELD AVE 410 N SPRINGFIELD AVE 417 N HARDING AVE 436 N HAMLIN AVE 451 N AVERS AVE 458 N HAMLIN AVE 518 N AVERS AVE 3918 W HURON ST 3910 W HURON ST 3947 W ONTARIO ST 3947 W ONTARIO ST 3947 W ONTARIO ST 3955 W CHICAGO AVE 4966 W OHIO ST 344 N LOCKWOOD AVE | Owned by City - | POS-2 RS-3 C3-1 PMD 9 RS-3 RS-3 RS-3 RS-3 RS-3 RS-3 RS-3 RS-3 | 37 AUSTIN 37 HUMBOLDT PARK 37 HUMBOLDT PARK 37 WEST GARFIELD PARK 37 WEST GARFIELD PARK 37 WEST GARFIELD PARK 37 HUMBOLDT PARK 37 AUSTIN 37 AUSTIN | Partially Verified Unverified Verified Verified Verified Unverified Verified Verified Verified Verified | 12/1/1998 |
| 16-11-127-048-0000 16-03-429-031-0000 16-11-302-009-0000 16-11-302-009-0000 16-11-302-009-0000 16-11-108-015-0000 16-11-108-015-0000 16-11-127-025-0000 16-11-127-025-0000 16-11-127-044-0000 16-11-127-019-0000 16-11-127-019-0000 16-11-129-010-0000 16-11-129-010-0000 16-11-120-029-0000 16-11-120-010-0000 16-11-110-010-0000 16-11-110-010-0000 16-11-110-010-0000 16-02-311-040-0000 16-09-202-014-0000 16-09-202-014-0000 16-09-202-014-0000 16-09-202-014-0000 16-09-2014-0000 16-09-2014-0000 16-09-2014-0000 16-09-2014-0000 16-09-2014-0000 16-09-2014-0000 16-09-2014-0000 16-09-2014-0000 16-09-2014-0000 16-09-2014-0000 16-09-2014-0000 16-09-2014-0000 | 402 N SPRINGFIELD AVE 4124 W CHICAGO AVE 336 N HARDING AVE 370 N AVERS AVE 375 N AVERS AVE 3935 W ERIE ST 3962 W ERIE ST 3960 W ERIE ST 401 N HARDING AVE 404 N SPRINGFIELD AVE 410 N SPRINGFIELD AVE 417 N HARDING AVE 436 N HAMLIN AVE 436 N HAMLIN AVE 451 N AVERS AVE 458 N HAMLIN AVE 518 N AVERS AVE 3918 W HURON ST 3910 W HURON ST 3947 W ONTARIO ST 3937 W ONTARIO ST 3937 W ONTARIO ST 3937 W ONTARIO ST 3937 W ONTARIO ST 3948 W OHO ST 344 N HOCKWOOD AVE 4946 W OHO ST 344 N LOCKWOOD AVE 1000 N AVERS AVE | Owned by City | POS-2 RS-3 C3-1 PMD 9 RS-3 RS-3 RS-3 RS-3 RS-3 RS-3 RS-3 RS-3 | 37 AUSTIN 37 HUMBOLDT PARK 37 HUMBOLDT PARK 37 WEST GARFIELD PARK 37 WEST GARFIELD PARK 37 WEST GARFIELD PARK 38 HUMBOLDT PARK 37 AUSTIN 37 AUSTIN 37 AUSTIN 37 HUMBOLDT PARK | Partially Verified Unverified Verified Verified Verified Unverified | 12/1/1998 - 12/1/1998 - 12/1/1998 - 12/1/1998 - 12/1/1998 - 12/1/1998 - 12/1/1998 - 12/1/1998 - 12/1/1998 - 12/1/1998 - 12/1/1998 - 12/1/1998 - 12/1/1998 - 12/1/1998 - 12/1/1998 - 12/1/1998 - 12/1/1998 - 12/1/1998 - 12/1/1998 - 12/1/1998 - 12/1/1998 - 12/1/1998 - 12/1/1998 - 12/1/1998 - 12/1/1998 - 12/1/1998 - 12/1/1998 - 12/1/1998 - 12/1/1998 - 12/1/1998 - 12/1/1998 - 12/1/1998 - 12/1/1998 - 12/1/1998 - 12/1/1998 - 12/1/1998 - 12/1/1998 - 12/1/1998 - 12/1/1998 - 12/1/1998 - 12/1/1998 - 12/1/1998 - 12/1/1998 - 12/1/1998 - 12/1/1998 - 12/1/1998 - 12/1/1998 - 12/1/1998 - 12/1/1998 - 12/1/1998 - 12/1/1998 - 12/1/1998 - 12/1/1998 - 12/1/1998 - 12/1/1998 - 12/1/1998 - 12/1/1998 - 12/1/1998 - 12/1/1998 - 12/1/1998 - 12/1/1998 - 12/1/1998 - 12/1/1998 - 12/1/1998 - 12/1/1998 - 12/1/1998 - 12/1/1998 - 12/1/1998 - 12/1/1998 - 12/1/1998 - 12/1/1998 - 12/1/1998 - 12/1/1998 - 12/1/1998 - 12/1/1998 - 12/1/1998 - 12/1/1998 - 12/1/1998 - 12/1/1998 - 12/1/1998 - 12/1/1998 - 12/1/1998 - 12/1/1998 - 12/1/1998 - 12/1/1998 - 12/1/1998 - 12/1/1998 - 12/1/1998 - 12/1/1998 - 12/1/1998 - 12/1/1998 - 12/1/1998 - 12/1/1998 - 12/1/1998 - 12/1/1998 - 12/1/1998 - 12/1/1998 - 12/1/1998 - 12/1/1998 - 12/1/1998 - 12/1/1998 - 12/1/1998 - 12/1/1998 - 12/1/1998 - 12/1/1998 - 12/1/1998 - 12/1/1998 - 12/1/1998 - 12/1/1998 - 12/1/1998 - 12/1/1998 - 12/1/1998 - 12/1/1998 - 12/1/1998 - 12/1/1998 - 12/1/1998 - 12/1/1998 - 12/1/1998 - 12/1/1998 - 12/1/1998 - 12/1/1998 - 12/1/1998 - 12/1/1998 - 12/1/1998 - 12/1/1998 - 12/1/1998 - 12/1/1998 - 12/1/1998 - 12/1/1998 - 12/1/1998 - 12/1/1998 - 12/1/1998 - 12/1/1998 - 12/1/1998 - 12/1/1998 - 12/1/1998 - 12/1/1998 - 12/1/1998 - 12/1/1998 - 12/1/1998 - 12/1/1998 - 12/1/1998 - 12/1/1998 - 12/1/1998 - 12/1/1998 - 12/1/1998 - 12/1/1998 - 12/1/1998 - 12/1/1998 - 12/1/1998 - 12/1/1998 - 12/1/1998 - 12/1/1998 - 12/1/1998 - 12/1/1998 - 12/1/1998 - 12/1/1998 - 12/1/1998 - 12/1/1998 - 12/1/1998 - 12/1/1998 - 12/1/1998 - 12/1/1998 - 12/1/1998 - 12/1/1998 - 12/1/1998 - 12/1/1998 - 12/1/1998 - 12/1/1998 - 12/1/1998 - 12/1/1 |
| 16-11-127-048-0000 16-03-429-031-0000 16-11-300-029-0000 16-11-303-006-0000 16-11-303-006-0000 16-11-303-006-0000 16-11-108-015-0000 16-11-108-016-0000 16-11-127-047-0000 16-11-127-047-0000 16-11-127-044-0000 16-11-129-0000 16-11-129-0000 16-11-129-00000 16-11-129-010-0000 16-11-101-010-0000 16-11-101-010-0000 16-11-1101-010-0000 16-11-1101-010-0000 16-11-1101-010-0000 16-11-1101-0000 16-11-1101-0000 16-11-1101-0000 16-11-1101-0000 16-11-1101-0000 16-11-1101-0000 16-11-1101-0000 16-11-1101-0000 16-11-1101-0000 16-02-317-040-0000 16-09-304-008-0000 | 402 N SPRINGFIELD AVE 4124 W CHICAGO AVE 336 N HARDING AVE 370 N AVERS AVE 375 N AVERS AVE 375 N AVERS AVE 3935 W ERIE ST 3960 W ERIE ST 3960 W ERIE ST 401 N HARDING AVE 404 N SPRINGFIELD AVE 410 N SPRINGFIELD AVE 410 N SPRINGFIELD AVE 417 N HARDING AVE 436 N HAMLIN AVE 451 N AVERS AVE 458 N HAMLIN AVE 518 N AVERS AVE 3918 W HURON ST 3910 W HURON ST 3947 W ONTARIO ST 3947 W ONTARIO ST 3947 W ONTARIO ST 3955 W CHICAGO AVE 4966 W OHIO ST 344 N LOCKWOOD AVE | Owned by City - | POS-2 RS-3 C3-1 PMD 9 RS-3 RS-3 RS-3 RS-3 RS-3 RS-3 RS-3 RS-3 | 37 AUSTIN 37 HUMBOLDT PARK 37 HUMBOLDT PARK 37 WEST GARFIELD PARK 37 WEST GARFIELD PARK 37 WEST GARFIELD PARK 37 HUMBOLDT PARK 37 AUSTIN 37 AUSTIN | Partially Verified Unverified Verified Verified Verified Unverified Verified Verified Verified Verified | 12/1/1998 |
| 16-11-127-048-0000 16-03-429-031-0000 16-11-300-029-0000 16-11-303-006-0000 16-11-303-006-0000 16-11-303-006-0000 16-11-108-015-0000 16-11-108-015-0000 16-11-127-025-0000 16-11-127-047-0000 16-11-127-047-0000 16-11-127-019-0000 16-11-129-032-0000 16-11-129-032-0000 16-11-129-032-0000 16-11-129-032-0000 16-11-101-038-0000 16-11-101-038-0000 16-11-110-015-0000 16-11-110-015-0000 16-09-214-025-0000 16-09-214-025-0000 16-09-214-025-0000 16-09-314-040-0000 16-09-311-040-0000 16-09-311-040-0000 16-09-311-040-0000 16-09-311-040-0000 16-09-311-040-0000 16-09-311-040-0000 16-09-311-040-0000 16-09-311-040-0000 16-09-311-040-0000 16-09-311-040-0000 | 402 N SPRINGFIELD AVE 4124 W CHICAGO AVE 336 N HARDING AVE 370 N AVERS AVE 375 N AVERS AVE 3935 W ERIE ST 3962 W ERIE ST 3966 W ERIE ST 401 N HARDING AVE 404 N SPRINGFIELD AVE 410 N SPRINGFIELD AVE 410 N SPRINGFIELD AVE 410 N SPRINGFIELD AVE 411 N HARDING AVE 436 N HAMLIN AVE 436 N HAMLIN AVE 431 N AVERS AVE 3918 W HURON ST 3944 W OHIO ST 3947 W ONTARIO ST 916 N HARDING AVE 4946 W OHIO ST 344 N LOCKWOOD AVE 4946 W OHIO ST 344 N LOCKWOOD AVE 1000 N AVERS AVE | Owned by City | POS-2 RS-3 C3-1 PMD 9 RS-3 RS-3 RS-3 RS-3 RS-3 RS-3 RS-3 RS-3 | 37 AUSTIN 37 HUMBOLDT PARK 37 HUMBOLDT PARK 37 WEST GARFIELD PARK 37 WEST GARFIELD PARK 37 WEST GARFIELD PARK 38 HUMBOLDT PARK 37 HUMBOLDT PARK | Partially Verified Unverified Verified Verified Verified Unverified | 12/1/1998 - 12/1/1998 - 12/1/1998 - 12/1/1998 - 12/1/1998 - 12/1/1998 - 12/1/1998 - 12/1/1998 - 12/1/1998 - 12/1/1998 - 12/1/1998 - 12/1/1998 - 12/1/1998 - 12/1/1998 - 12/1/1998 - 12/1/1998 - 12/1/1998 - 12/1/1998 - 12/1/1998 - 12/1/1998 - 12/1/1998 - 12/1/1998 - 12/1/1998 - 12/1/1998 - 12/1/1998 - 12/1/1998 - 12/1/1998 - 12/1/1998 - 12/1/1998 - 12/1/1998 - 12/1/1998 - 12/1/1998 - 12/1/1998 - 12/1/1998 - 12/1/1998 - 12/1/1998 - 12/1/1998 - 12/1/1998 - 12/1/1998 - 12/1/1998 - 12/1/1998 - 12/1/1998 - 12/1/1998 - 12/1/1998 - 12/1/1998 - 12/1/1998 - 12/1/1998 - 12/1/1998 - 12/1/1998 - 12/1/1998 - 12/1/1998 - 12/1/1998 - 12/1/1998 - 12/1/1998 - 12/1/1998 - 12/1/1998 - 12/1/1998 - 12/1/1998 - 12/1/1998 - 12/1/1998 - 12/1/1998 - 12/1/1998 - 12/1/1998 - 12/1/1998 - 12/1/1998 - 12/1/1998 - 12/1/1998 - 12/1/1998 - 12/1/1998 - 12/1/1/1998 - 12/1/1/1998 - 12/1/1/1998 - 12/1/1/1998 - 12/1/1/1998 - 12/1/1/1998 - 12/1/1/1998 - 12/1/1/1998 - 12/1/1/1998 - 12/1/1/1998 - 12/1/1/1998 - 12/1/1/1998 - 12/1/1/1998 - 12/1/1/1998 - 12/1/1/1998 - 12/1/1/1998 - 12/1/1/1998 - 12/1/1/1998 - 12/1/1/1998 - 12/1/1/1998 - 12/1/1/1998 - 12/1/1/1998 - 12/1/1/1998 - 12/1/1/1998 - 12/1/1/1998 - 12/1/1998 - 12/1/1/1998 - 12/1/1/1998 - 12/1/1/1998 - 12/1/1/1998 - 12/1/1/1998 - 12/1/1/1998 - 12/1/1/1998 - 12/1/1/1998 - 12/1/1/1998 - 12/1/1/1998 - 12/1/1/1998 - 12/1/1/1998 - 12/1/1998 - 12/1/1/1998 - 12/1/1/1998 - 12/1/1/1998 - 12/1/1/1998 - 12/1/1/1998 - 12/1/1/1998 - 12/1/1/1998 - 12/1/1/1998 - 12/1/1/1998 - 12/1/1/1998 - 12/1/1/1998 - 12/1/1/1998 - 12/1/1/1998 - 12/1/1/1998 - 12/1/1/1998 - 12/1/1/1998 - 12/1/1/1998 - 12/1/1/1998 - 12/1/1/1998 - 12/1/1/1998 - 12/1/1/1998 - 12/1/1/1998 - 12/1/1/1998 - 12/1/1/1998 - 12/1/1/1998 - 12/1/1/1998 - 12/1/1/1998 - 12/1/1/1998 - 12/1/1/1998 - 12/1/1/1998 - 12/1/1/1998 - 12/1/1/1998 - 12/1/1/1/1998 - 12/1/1/1998 - 12/1/1/1998 - 12/1/1/1998 - 12/1/1/1998 - 12/1/1/1/19 |
| 16-11-127-048-0000 16-03-429-031-0000 16-11-300-029-0000 16-11-302-009-0000 16-11-303-006-0000 16-11-303-006-0000 16-11-108-015-0000 16-11-108-016-0000 16-11-127-047-0000 16-11-127-047-0000 16-11-127-044-0000 16-11-129-032-0000 16-11-129-032-0000 16-11-129-032-0000 16-11-120-032-0000 16-11-101-038-0000 16-11-101-038-0000 16-11-101-010-0000 16-11-1101-010-0000 16-11-1101-010-0000 16-11-1101-010-0000 16-11-1101-010-0000 16-02-317-040-0000 16-02-317-040-0000 16-02-311-040-0000 16-02-311-040-0000 16-03-314-040-0000 16-03-314-040-0000 16-03-314-040-0000 16-03-314-040-0000 16-03-314-040-0000 16-03-314-040-0000 16-03-314-040-0000 16-03-314-040-0000 16-03-314-040-0000 16-11-1100-010-0000 | 402 N SPRINGFIELD AVE 4124 W CHICAGO AVE 336 N HARDING AVE 370 N AVERS AVE 375 N AVERS AVE 375 N AVERS AVE 3935 W ERIE ST 3960 W ERIE ST 3960 W ERIE ST 401 N HARDING AVE 404 N SPRINGFIELD AVE 410 N SPRINGFIELD AVE 410 N SPRINGFIELD AVE 417 N HARDING AVE 436 N HAMLIN AVE 451 N AVERS AVE 3918 W HURON ST 3910 W HURON ST 3947 W ONTARIO ST 3937 W ONTARIO ST 3937 W ONTARIO ST 916 N HARDING AVE 5025 W CHICAGO AVE 4946 W OHIO ST 344 N LOCKWOOD AVE 1000 N AVERS AVE 514 N AVERS AVE 539 N PULASKI RD | Owned by City | POS-2 RS-3 C3-1 PMD 9 RS-3 RS-3 RS-3 RS-3 RS-3 RS-3 RS-3 RS-3 | 37 AUSTIN 37 HUMBOLDT PARK 37 HUMBOLDT PARK 37 WEST GARFIELD PARK 37 WEST GARFIELD PARK 38 WEST GARFIELD PARK 39 WEST GARFIELD PARK 37 HUMBOLDT PARK 37 WEST GARFIELD PARK 37 WEST GARFIELD PARK 37 WEST GARFIELD PARK 37 HUMBOLDT PARK | Partially Verified Unverified Verified Verified Verified Unverified Verified Verified Verified Verified Verified Verified Verified Verified | 12/1/1998 - 12/1/1998 - 12/1/1998 - 12/1/1998 - 12/1/1998 - 12/1/1998 - |
| 16-11-127-048-0000 16-03-429-031-0000 16-11-300-29-0000 16-11-302-009-0000 16-11-303-006-0000 16-11-303-006-0000 16-11-108-015-0000 16-11-108-016-0000 16-11-108-016-0000 16-11-127-047-0000 16-11-127-047-0000 16-11-127-044-0000 16-11-129-0010000 16-11-129-0010000 16-11-129-010000 16-11-108-018-0000 16-11-101-018-0000 16-11-101-018-0000 16-11-101-010-0000 16-11-101-010-0000 16-02-317-040-0000 16-09-210-210-0000 16-09-210-210-0000 16-09-210-310-0000 16-09-310-310-0000 16-11-1300-013-0000 16-11-1300-013-0000 16-11-1300-013-0000 16-11-1300-013-0000 16-11-1300-013-0000 16-11-1300-013-0000 16-11-1300-013-0000 16-11-1108-028-0000 16-11-1108-028-0000 16-11-1108-028-0000 16-11-1108-028-0000 16-11-1100-013-0000 | 402 N SPRINGFIELD AVE 4124 W CHICAGO AVE 336 N HARDING AVE 370 N AVERS AVE 375 N AVERS AVE 3935 W ERIE ST 3962 W ERIE ST 401 N HARDING AVE 404 N SPRINGFIELD AVE 410 N SPRINGFIELD AVE 411 N HARDING AVE 436 N HARDING AVE 436 N HARDING AVE 436 N HARDING AVE 436 N HARDING AVE 431 N AVERS AVE 518 N AVERS AVE 518 N AVERS AVE 51910 W HURON ST 3910 W HURON ST 3947 W ONTARIO ST 3937 W ONTARIO ST 3937 W ONTARIO ST 3948 W OHIO ST 344 N LOCKWOOD AVE 5000 N AVERS AVE 514 N AVERS AVE 514 N AVERS AVE 515 N AVERS AVE 515 N OHIO ST 347 N COCKWOOD AVE 5100 N AVERS AVE 514 N AVERS AVE 514 N AVERS AVE 515 N PULLASKI RD 337 N PULLASKI RD 337 N PULLASKI RD 3396 W ERIE ST 3950 W OHIO ST | Owned by City | POS-2 RS-3 C3-1 PMD 9 RS-3 RS-3 RS-3 RS-3 RS-3 RS-3 RS-3 RS-3 | 37 AUSTIN 37 HUMBOLDT PARK 37 HUMBOLDT PARK 37 WEST GARFIELD PARK 37 WEST GARFIELD PARK 37 WEST GARFIELD PARK 37 HUMBOLDT PARK | Partially Verified Unverified Unverified Verified Unverified Verified | 12/1/1998 - 12/1/1998 - 12/1/1998 - 12/1/1998 - 12/1/1998 - 12/1/1998 - 7/17/1998 - |
| 16-11-127-048-0000 16-03-429-031-0000 16-11-302-009-0000 16-11-302-009-0000 16-11-302-009-0000 16-11-303-006-0000 16-11-108-015-0000 16-11-108-016-0000 16-11-127-025-0000 16-11-127-025-0000 16-11-127-044-0000 16-11-127-019-0000 16-11-129-032-0000 16-11-129-032-0000 16-11-129-032-0000 16-11-138-0000 16-11-108-018-0000 16-11-101-041-0000 16-11-101-041-0000 16-11-101-041-0000 16-11-101-041-0000 16-11-101-041-0000 16-11-101-041-0000 16-11-101-041-0000 16-11-101-041-0000 16-11-101-041-0000 16-11-101-041-0000 16-11-101-041-0000 16-09-201-04-0000 16-09-201-04-0000 16-09-201-04-0000 16-11-101-041-0000 16-11-101-041-0000 16-11-101-041-0000 16-11-101-041-0000 16-11-101-041-0000 16-11-101-041-0000 16-11-101-041-0000 16-11-101-041-0000 16-11-101-041-0000 16-11-101-041-0000 16-11-101-041-0000 16-11-101-041-0000 16-11-101-041-0000 16-11-101-041-0000 16-11-101-041-0000 | 402 N SPRINGFIELD AVE 4124 W CHICAGO AVE 336 N HARDING AVE 370 N AVERS AVE 375 N AVERS AVE 3935 W ERIE ST 3962 W ERIE ST 3960 W ERIE ST 401 N HARDING AVE 404 N SPRINGFIELD AVE 410 N SPRINGFIELD AVE 411 N HARDING AVE 436 N HAMLIN AVE 436 N HAMLIN AVE 436 N HAMLIN AVE 451 N AVERS AVE 458 N HAMLIN AVE 518 N AVERS AVE 319 W HURON ST 3910 W HURON ST 3917 W ONTARIO ST 3937 W ONTARIO ST 3937 W ONTARIO ST 3947 W ONTARIO ST 3950 W OHIO ST 344 N AVERS AVE 339 N PULASKI RD 337 N PULASKI RD 337 N PULASKI RD 337 N PULASKI RD 3395 W ERIE ST 3950 W OHIO ST | Owned by City | POS-2 RS-3 C3-1 PMD 9 RS-3 RS-3 RS-3 RS-3 RS-3 RS-3 RS-3 RS-3 | 37 AUSTIN 37 HUMBOLDT PARK 37 HUMBOLDT PARK 37 WEST GARFIELD PARK 38 WEST GARFIELD PARK 37 WEST GARFIELD PARK 38 HUMBOLDT PARK 37 HUMBOLDT PARK 38 HUMBOLDT PARK 37 WEST GARFIELD PARK 37 HUMBOLDT PARK | Partially Verified Unverified Verified Verified Verified Unverified Verified | 12/1/1998 |
| 16-11-127-048-0000 16-03-429-031-0000 16-11-300-029-0000 16-11-303-006-0000 16-11-303-006-0000 16-11-303-006-0000 16-11-108-015-0000 16-11-108-015-0000 16-11-108-016-0000 16-11-127-025-0000 16-11-127-047-0000 16-11-127-047-0000 16-11-127-019-0000 16-11-129-032-0000 16-11-129-032-0000 16-11-129-032-0000 16-11-129-032-0000 16-11-101-038-0000 16-11-101-038-0000 16-11-101-038-0000 16-11-101-038-0000 16-09-214-025-0000 16-09-214-025-0000 16-09-214-025-0000 16-09-211-040-0000 16-11-1300-013-0000 16-11-1300-013-0000 16-11-1300-013-0000 16-11-1300-013-0000 16-11-1300-013-0000 16-11-110-028-0000 16-11-110-028-0000 16-11-110-028-0000 16-11-110-038-0000 16-11-110-038-0000 16-11-110-038-0000 16-11-110-038-0000 16-11-110-038-0000 16-11-110-038-0000 16-11-1110-038-0000 | 402 N SPRINGFIELD AVE 4124 W CHICAGO AVE 336 N HARDING AVE 370 N AVERS AVE 375 N AVERS AVE 3935 W ERIE ST 3962 W ERIE ST 3960 W ERIE ST 401 N HARDING AVE 404 N SPRINGFIELD AVE 410 N SPRINGFIELD AVE 410 N SPRINGFIELD AVE 411 N HARDING AVE 436 N HAMLIN AVE 436 N HAMLIN AVE 4318 N AVERS AVE 3918 W HURON ST 3910 W HURON ST 3947 W ONTARIO ST 3947 W ONTARIO ST 916 N HARDING AVE 5025 W CHICAGO AVE 4946 W OHIO ST 344 N LOCKWOOD AVE 1000 N AVERS AVE 339 N PULASKI RD 337 N PULASKI RD | Owned by City | POS-2 RS-3 C3-1 PMD 9 RS-3 RS-3 RS-3 RS-3 RS-3 RS-3 RS-3 RS-3 | 37 AUSTIN 37 HUMBOLDT PARK 37 HUMBOLDT PARK 37 WEST GARFIELD PARK 37 WEST GARFIELD PARK 37 WEST GARFIELD PARK 37 HUMBOLDT PARK | Partially Verified Unverified Unverified Verified Verified Unverified Verified Verified Verified Verified Verified Verified Verified Verified Unverified | 12/1/1998 - 12/1/1998 - 12/1/1998 - 12/1/1998 - 12/1/1998 - 12/1/1998 - 7/17/1998 - |
| 16-11-127-048-0000 16-03-429-031-0000 16-11-302-009-0000 16-11-302-009-0000 16-11-303-006-0000 16-11-108-015-0000 16-11-108-015-0000 16-11-108-016-0000 16-11-127-025-0000 16-11-127-025-0000 16-11-127-025-0000 16-11-127-019-0000 16-11-129-010-0000 16-11-129-010-0000 16-11-129-010-0000 16-11-129-010-0000 16-11-101-010-0000 16-11-101-010-0000 16-11-101-010-0000 16-11-101-010-0000 16-09-201-010-0000 16-09-201-010-0000 16-09-201-010-0000 16-09-201-010-0000 16-09-201-010-0000 16-09-201-010-0000 16-11-101-010-0000 16-11-101-010-0000 16-01-101-010-0000 16-01-101-010-0000 16-01-101-010-0000 16-01-101-010-0000 16-11-101-010-0000 16-11-101-010-0000 16-11-101-010-0000 16-11-101-010-0000 16-11-101-010-0000 16-11-101-010-0000 16-11-101-010-0000 16-11-101-010-0000 16-11-101-010-0000 16-11-101-010-0000 16-11-101-010-0000 16-11-101-010-0000 16-11-101-010-0000 16-11-101-010-0000 | 402 N SPRINGFIELD AVE 4124 W CHICAGO AVE 336 N HARDING AVE 370 N AVERS AVE 375 N AVERS AVE 3935 W ERIE ST 3962 W ERIE ST 3960 W ERIE ST 401 N HARDING AVE 404 N SPRINGFIELD AVE 410 N SPRINGFIELD AVE 411 N HARDING AVE 436 N HAMLIN AVE 436 N HAMLIN AVE 436 N HAMLIN AVE 451 N AVERS AVE 458 N HAMLIN AVE 518 N AVERS AVE 319 W HURON ST 3910 W HURON ST 3917 W ONTARIO ST 3937 W ONTARIO ST 3937 W ONTARIO ST 3947 W ONTARIO ST 3950 W OHIO ST 344 N AVERS AVE 339 N PULASKI RD 337 N PULASKI RD 337 N PULASKI RD 337 N PULASKI RD 3395 W ERIE ST 3950 W OHIO ST | Owned by City | POS-2 RS-3 C3-1 PMD 9 RS-3 RS-3 RS-3 RS-3 RS-3 RS-3 RS-3 RS-3 | 37 AUSTIN 37 HUMBOLDT PARK 37 HUMBOLDT PARK 37 WEST GARFIELD PARK 38 WEST GARFIELD PARK 37 WEST GARFIELD PARK 38 HUMBOLDT PARK 37 HUMBOLDT PARK 38 HUMBOLDT PARK 37 WEST GARFIELD PARK 37 HUMBOLDT PARK | Partially Verified Unverified Verified Verified Verified Unverified Verified | 12/1/1998 - 12/1/1998 - 1 |
| 16-11-127-048-0000 16-03-429-031-0000 16-11-302-009-0000 16-11-302-009-0000 16-11-302-009-0000 16-11-108-015-0000 16-11-108-015-0000 16-11-108-015-0000 16-11-127-025-0000 16-11-127-025-0000 16-11-127-025-0000 16-11-127-019-0000 16-11-127-019-0000 16-11-129-032-0000 16-11-129-032-0000 16-11-129-024-0000 16-11-120-029-0000 16-11-101-038-0000 16-11-101-041-0000 16-11-110-010-0000 16-11-110-105-0000 16-09-202-014-0000 16-09-202-014-0000 16-09-202-014-0000 16-11-101-015-0000 16-09-304-0000 16-11-101-015-0000 16-09-304-0000 16-11-101-015-0000 16-09-304-0000 16-11-101-015-0000 16-11-101-015-0000 16-11-101-015-0000 16-11-101-015-0000 16-11-101-015-0000 16-11-101-015-0000 16-11-101-015-0000 16-11-101-015-0000 16-11-101-015-0000 16-11-101-015-0000 16-11-101-0018-0000 16-11-101-0018-0000 16-11-101-0018-0000 16-11-101-008-0000 16-11-110-004-0000 16-11-110-004-0000 | 402 N SPRINGFIELD AVE 4124 W CHICAGO AVE 336 N HARDING AVE 370 N AVERS AVE 375 N AVERS AVE 3935 W ERIE ST 3962 W ERIE ST 3960 W ERIE ST 401 N HARDING AVE 404 N SPRINGFIELD AVE 410 N SPRINGFIELD AVE 417 N HARDING AVE 436 N HARDING AVE 436 N HARDING AVE 436 N HARDING AVE 458 N HARDING AVE 458 N HARDING ST 3919 W HURON ST 3919 W HURON ST 3947 W ONTARIO ST 3937 W ONTARIO ST 3937 W ONTARIO ST 3948 W OHIO ST 344 N LOCKWOOD AVE 1000 N AVERS AVE 514 N AVERS AVE 514 N AVERS AVE 515 W CHICAGO AVE 4946 W OHIO ST 347 N PULASKI RD 337 N PULASKI RD 336 W ERIE ST 506 N SPRINGFIELD AVE 3951 W ONTARIO ST | Owned by City | POS-2 RS-3 C3-1 PMD 9 RS-3 RS-3 RS-3 RS-3 RS-3 RS-3 RS-3 RS-3 | 37 AUSTIN 37 HUMBOLDT PARK 37 WEST GARFIELD PARK 37 WEST GARFIELD PARK 37 WEST GARFIELD PARK 37 WEST GARFIELD PARK 37 HUMBOLDT PARK | Partially Verified Unverified Unverified Verified Unverified | 12/1/1998 |
| 16-11-127-048-0000 16-03-429-031-0000 16-11-302-009-0000 16-11-302-009-0000 16-11-302-009-0000 16-11-303-006-0000 16-11-108-015-0000 16-11-108-016-0000 16-11-127-025-0000 16-11-127-025-0000 16-11-127-044-0000 16-11-127-019-0000 16-11-127-019-0000 16-11-129-032-0000 16-11-129-032-0000 16-11-129-024-0000 16-11-129-024-0000 16-11-101-038-0000 16-11-101-041-0000 16-11-110-1041-0000 16-11-110-1041-0000 16-11-110-1041-0000 16-11-110-105-0000 16-09-202-014-0000 16-09-202-014-0000 16-09-202-014-0000 16-09-301-00000 16-11-100-00000 16-11-100-0000000000 | 402 N SPRINGFIELD AVE 4124 W CHICAGO AVE 336 N HARDING AVE 370 N AVERS AVE 375 N AVERS AVE 3935 W ERIE ST 3962 W ERIE ST 3960 W ERIE ST 401 N HARDING AVE 404 N SPRINGFIELD AVE 410 N SPRINGFIELD AVE 417 N HARDING AVE 436 N HARLIN AVE 436 N HARLIN AVE 4518 N AVERS AVE 3918 W HURON ST 3919 W HURON ST 3919 W HURON ST 3937 W ONTARIO ST 3937 W ONTARIO ST 3937 W ONTARIO ST 3044 N LOCKWODD AVE 1000 N AVERS AVE 514 N AVERS AVE 515 N AVERS AVE 516 N HARDING AVE 5025 W CHICAGO AVE 4946 W OHIO ST 344 N LOCKWODD AVE 1000 N AVERS AVE 514 N AVERS AVE 514 N AVERS AVE 519 N OHIO ST 393 N PULASKI RD 393 N PULASKI RD 3936 W ERIE ST 5950 W OHIO ST 506 N SPRINGFIELD AVE 3951 W ONTARIO ST 507 N CENTRAL AVE 51524 W KINZIE ST 4856 W RACE AVE | Owned by City | POS-2 RS-3 C3-1 PMD 9 RS-3 RS-3 RS-3 RS-3 RS-3 RS-3 RS-3 RS-3 | 37 AUSTIN 37 HUMBOLDT PARK 37 WEST GARFIELD PARK 37 WEST GARFIELD PARK 37 WEST GARFIELD PARK 37 WEST GARFIELD PARK 37 HUMBOLDT PARK 38 HUMBOLDT PARK 39 HUMBOLDT PARK 31 HUMBOLDT PARK | Partially Verified Unverified Unverified Verified Unverified | 12/1/1998 - 12/1/1998 - 12/1/1998 - 12/1/1998 - 12/1/1998 - 12/1/1998 - 4/3/1998 - |
| 16-11-127-048-0000 16-03-429-031-0000 16-11-300-029-0000 16-11-302-009-0000 16-11-302-009-0000 16-11-302-009-0000 16-11-108-015-0000 16-11-108-015-0000 16-11-127-025-0000 16-11-127-025-0000 16-11-127-025-0000 16-11-127-039-0000 16-11-127-039-0000 16-11-129-032-0000 16-11-129-032-0000 16-11-129-032-0000 16-11-138-0000 16-11-103-0000 16-11-101-0000 16-11-101-0000 16-11-101-0000 16-11-101-0000 16-11-101-0000 16-11-101-0000 16-11-101-0000 16-11-101-0000 16-11-101-0000 16-11-101-0000 16-11-101-0000 16-11-101-0000 16-11-101-0000 16-11-101-0000 16-11-101-0000 16-11-101-0000 16-11-101-0000 16-11-101-0000 16-11-101-0000 16-11-101-0000 16-11-101-0000 16-11-101-0000 16-11-101-0000 16-11-101-0000 16-11-101-0000 16-11-101-0000 16-11-101-0000 16-11-101-0000 16-11-101-0000 16-11-101-0000 16-11-101-0000 16-11-101-0000 16-11-101-0000 16-11-101-0000 16-11-101-00000 16-11-101-001-0000 16-10-11-101-0000 16-10-11-101-00000 16-10-11-101-00000 16-10-11-101-00000 16-09-124-030-0000 16-09-22-031-0000 | 402 N SPRINGFIELD AVE 4124 W CHICAGO AVE 336 N HARDING AVE 370 N AVERS AVE 375 N AVERS AVE 3935 W ERIE ST 3962 W ERIE ST 3960 W ERIE ST 401 N HARDING AVE 404 N SPRINGFIELD AVE 410 N SPRINGFIELD AVE 410 N SPRINGFIELD AVE 411 N AVEN AVE 436 N HARDING AVE 436 N HARDING AVE 436 N HARDING AVE 431 N AVERS AVE 431 N AVERS AVE 431 N AVERS AVE 4310 W HURON ST 3844 W OHIO ST 3937 W ONTARIO ST 3937 W ONTARIO ST 3937 W ONTARIO ST 344 N LOCKWOOD AVE 4046 W OHIO ST 344 N LOCKWOOD AVE 514 N AVERS AVE 514 N AVERS AVE 515 N AVERS AVE 515 N AVERS AVE 516 N HARDING AVE 5025 W CHICAGO AVE 4946 W OHIO ST 344 N LOCKWOOD AVE 5100 N AVERS AVE 513 N AVERS AVE 513 N AVERS AVE 514 N AVERS AVE 515 N OHIO ST 606 N SPRINGFIELD AVE 3951 W ONTARIO ST 3957 W ERIE ST 557 N CENTRAL AVE 5224 W KINZIE ST 4856 W RACE AVE 4814 W HUBBARD ST | Owned by City | POS-2 RS-3 C3-1 PMD 9 RS-3 RS-3 RS-3 RS-3 RS-3 RS-3 RS-3 RS-3 | 37 AUSTIN 37 HUMBOLDT PARK 37 HUMBOLDT PARK 37 WEST GARFIELD PARK 38 WEST GARFIELD PARK 38 WEST GARFIELD PARK 39 HUMBOLDT PARK 37 HUMBOLDT PARK 37 HUMBOLDT PARK 37 HUMBOLDT PARK 38 HUMBOLDT PARK 37 HUMBOLDT PARK 38 HUMBOLDT PARK 39 HUMBOLDT PARK 30 HUMBOLDT PARK 31 HUMBOLDT PAR | Partially Verified Unverified Verified Verified Unverified | 12/1/1998 - 12/1/1998 - 1 |
| 16-11-127-048-0000 16-03-429-031-0000 16-11-300-029-0000 16-11-303-006-0000 16-11-303-006-0000 16-11-103-015-0000 16-11-108-015-0000 16-11-108-015-0000 16-11-1108-016-0000 16-11-127-025-0000 16-11-127-025-0000 16-11-127-044-0000 16-11-127-049-0000 16-11-129-032-0000 16-11-129-032-0000 16-11-129-032-0000 16-11-129-032-0000 16-11-101-038-0000 16-11-101-038-0000 16-11-101-038-0000 16-03-137-040-0000 16-03-137-040-0000 16-03-131-040-0000 16-03-131-040-0000 16-11-1300-013-0000 16-11-1300-013-0000 16-11-1300-013-0000 16-11-1300-013-0000 16-11-1300-013-0000 16-11-110-032-0000 16-11-110-032-0000 16-11-110-032-0000 16-11-110-032-0000 16-11-110-032-0000 16-11-110-032-0000 16-11-110-032-0000 16-11-110-032-0000 16-11-110-032-0000 16-11-110-032-0000 16-11-110-032-0000 16-11-110-032-0000 16-11-110-032-0000 16-11-110-032-0000 16-11-110-032-0000 16-11-110-032-0000 16-11-110-032-0000 16-11-110-032-0000 16-11-110-032-0000 16-11-110-032-0000 16-11-110-032-0000 16-03-12-033-0000 16-03-12-033-0000 16-03-12-033-0000 16-03-12-033-0000 | 402 N SPRINGFIELD AVE 4124 W CHICAGO AVE 336 N HARDING AVE 370 N AVERS AVE 375 N AVERS AVE 3935 W ERIE ST 3962 W ERIE ST 3960 W ERIE ST 401 N HARDING AVE 404 N SPRINGFIELD AVE 410 N SPRINGFIELD AVE 410 N SPRINGFIELD AVE 411 N HARDING AVE 436 N HAMLIN AVE 436 N HAMLIN AVE 4318 N AVERS AVE 3918 W HURON ST 3910 W HURON ST 3910 W HURON ST 3947 W ONTARIO ST 3947 W ONTARIO ST 916 N HARDING AVE 5025 W CHICAGO AVE 4946 W OHIO ST 344 N LOCKWOOD AVE 1000 N AVERS AVE 339 N PULASKI RD 337 N PULASKI RD 337 N PULASKI RD 337 N PULASKI RD 337 N PULASKI RD 3936 W ERIE ST 3950 W OHIO ST 606 N SPRINGFIELD AVE 3951 W ONTARIO ST 3957 W ERIE ST 3957 W CENTRALION ST 3957 W ERIE ST 557 N CENTRALI AVE 5224 W KINZIE ST 4856 W RACE AVE 4814 W HUBBARD ST 3942 W CHICAGO AVE | Owned by City | POS-2 RS-3 C3-1 PMD 9 RS-3 RS-3 RS-3 RS-3 RS-3 RS-3 RS-3 RS-3 | 37 AUSTIN 37 HUMBOLDT PARK 37 WEST GARFIELD PARK 37 WEST GARFIELD PARK 37 WEST GARFIELD PARK 37 WEST GARFIELD PARK 37 HUMBOLDT PARK 37 HUMBOLD | Partially Verified Unverified Unverified Verified Unverified | 12/1/1998 - 12/1/1998 - 12/1/1998 - 12/1/1998 - 12/1/1998 - 12/1/1998 - 4/3/1998 - |
| 16-11-127-048-0000 16-03-429-031-0000 16-11-302-009-0000 16-11-302-009-0000 16-11-302-009-0000 16-11-302-009-0000 16-11-108-015-0000 16-11-108-016-0000 16-11-127-025-0000 16-11-127-025-0000 16-11-127-025-0000 16-11-127-044-0000 16-11-127-019-0000 16-11-129-032-0000 16-11-129-032-0000 16-11-129-032-0000 16-11-139-032-0000 16-11-101-041-0000 16-11-101-041-0000 16-11-101-041-0000 16-11-101-041-0000 16-11-101-041-0000 16-11-101-041-0000 16-11-101-041-0000 16-11-101-041-0000 16-11-101-041-0000 16-09-302-0000 16-09-302-0000 16-09-302-0000 16-11-101-0012-0000 16-11-101-0012-0000 16-11-101-0012-0000 16-11-101-0012-0000 16-11-101-0012-0000 16-11-101-0012-0000 16-11-101-0012-0000 16-11-101-0012-0000 16-11-101-0012-0000 16-11-1109-0012-0000 16-11-1109-0012-0000 16-11-1109-0012-0000 16-11-1109-0012-0000 16-09-312-0010000 16-09-329-033-0000 16-09-329-033-0000 16-09-329-033-0000 16-09-323-039-0000 | 402 N SPRINGFIELD AVE 4124 W CHICAGO AVE 336 N HARDING AVE 375 N AVERS AVE 375 N AVERS AVE 3935 W ERIE ST 3962 W ERIE ST 3960 W ERIE ST 401 N HARDING AVE 404 N SPRINGFIELD AVE 410 N SPRINGFIELD AVE 411 N HARDING AVE 436 N HAMLIN AVE 436 N HAMLIN AVE 451 N AVERS AVE 458 N HAMLIN AVE 451 N AVERS AVE 3918 W HURON ST 3910 W HURON ST 3910 W HURON ST 3917 W ONTARIO ST 3937 W ONTARIO ST 3937 W ONTARIO ST 3947 W ONTARIO ST 3948 W OHIO ST 344 N LOCKWOOD AVE 1000 N AVERS AVE 514 N AVERS AVE 514 N AVERS AVE 515 N OHIO ST 305 W CHICAGO AVE 4946 W OHIO ST 306 W CHICAGO AVE 4946 W OHIO ST 307 N PULASKI RD 307 N PULASKI RD 307 N PULASKI RD 307 N PULASKI RD 307 W ONTARIO ST 3950 W ERIE ST 3950 W OHIO ST 606 N SPRINGFIELD AVE 3951 W ONTARIO ST 3957 W ERIE ST 557 N CENTRAL AVE 5224 W KINZIE ST 4856 W RACE AVE 4814 W HUBBARD ST 3941 LARAMIE AVE | Owned by City | POS-2 RS-3 C3-1 PMD 9 RS-3 RS-3 RS-3 RS-3 RS-3 RS-3 RS-3 RS-3 | 37 AUSTIN 37 HUMBOLDT PARK 37 WEST GARFIELD PARK 37 WEST GARFIELD PARK 37 WEST GARFIELD PARK 37 WEST GARFIELD PARK 37 HUMBOLDT PARK 38 HUMBOLDT PARK 39 HUMBOLDT PARK 30 HUMBOLDT PARK 31 HUMBOLDT PARK | Partially Verified Unverified Unverified Verified Unverified | 12/1/1998 |
| 16-11-127-048-0000 16-03-429-031-0000 16-11-300-029-0000 16-11-303-006-0000 16-11-303-006-0000 16-11-103-015-0000 16-11-108-015-0000 16-11-108-015-0000 16-11-1108-016-0000 16-11-127-025-0000 16-11-127-025-0000 16-11-127-044-0000 16-11-127-049-0000 16-11-129-032-0000 16-11-129-032-0000 16-11-129-032-0000 16-11-129-032-0000 16-11-101-038-0000 16-11-101-038-0000 16-11-101-038-0000 16-03-137-040-0000 16-03-137-040-0000 16-03-131-040-0000 16-03-131-040-0000 16-11-1300-013-0000 16-11-1300-013-0000 16-11-1300-013-0000 16-11-1300-013-0000 16-11-1300-013-0000 16-11-110-032-0000 16-11-110-032-0000 16-11-110-032-0000 16-11-110-032-0000 16-11-110-032-0000 16-11-110-032-0000 16-11-110-032-0000 16-11-110-032-0000 16-11-110-032-0000 16-11-110-032-0000 16-11-110-032-0000 16-11-110-032-0000 16-11-110-032-0000 16-11-110-032-0000 16-11-110-032-0000 16-11-110-032-0000 16-11-110-032-0000 16-11-110-032-0000 16-11-110-032-0000 16-11-110-032-0000 16-11-110-032-0000 16-03-12-033-0000 16-03-12-033-0000 16-03-12-033-0000 16-03-12-033-0000 | 402 N SPRINGFIELD AVE 4124 W CHICAGO AVE 336 N HARDING AVE 370 N AVERS AVE 375 N AVERS AVE 3935 W ERIE ST 3962 W ERIE ST 3960 W ERIE ST 401 N HARDING AVE 404 N SPRINGFIELD AVE 410 N SPRINGFIELD AVE 410 N SPRINGFIELD AVE 411 N HARDING AVE 436 N HAMLIN AVE 436 N HAMLIN AVE 4318 N AVERS AVE 3918 W HURON ST 3910 W HURON ST 3910 W HURON ST 3947 W ONTARIO ST 3947 W ONTARIO ST 916 N HARDING AVE 5025 W CHICAGO AVE 4946 W OHIO ST 344 N LOCKWOOD AVE 1000 N AVERS AVE 339 N PULASKI RD 337 N PULASKI RD 337 N PULASKI RD 337 N PULASKI RD 337 N PULASKI RD 3936 W ERIE ST 3950 W OHIO ST 606 N SPRINGFIELD AVE 3951 W ONTARIO ST 3957 W ERIE ST 3957 W CENTRALION ST 3957 W ERIE ST 557 N CENTRALI AVE 5224 W KINZIE ST 4856 W RACE AVE 4814 W HUBBARD ST 3942 W CHICAGO AVE | Owned by City | POS-2 RS-3 C3-1 PMD 9 RS-3 RS-3 RS-3 RS-3 RS-3 RS-3 RS-3 RS-3 | 37 AUSTIN 37 HUMBOLDT PARK 37 WEST GARFIELD PARK 37 WEST GARFIELD PARK 37 WEST GARFIELD PARK 37 WEST GARFIELD PARK 37 HUMBOLDT PARK 37 HUMBOLD | Partially Verified Unverified Unverified Verified Unverified | 12/1/1998 - 12/1/1998 - 1 |
| 16-11-127-048-0000 16-03-429-031-0000 16-11-300-029-0000 16-11-302-009-0000 16-11-302-009-0000 16-11-108-015-0000 16-11-108-015-0000 16-11-108-016-0000 16-11-127-025-0000 16-11-127-025-0000 16-11-127-039-0000 16-11-127-039-0000 16-11-129-032-0000 16-11-129-032-0000 16-11-129-032-0000 16-11-129-032-0000 16-11-139-032-0000 16-11-101-038-0000 16-11-101-038-0000 16-11-101-038-0000 16-11-101-038-0000 16-11-108-018-018-018-018-018-018-018-018- | 402 N SPRINGFIELD AVE 4124 W CHICAGO AVE 336 N HARDING AVE 375 N AVERS AVE 375 N AVERS AVE 375 N AVERS AVE 3935 W ERIE ST 3962 W ERIE ST 3960 W ERIE ST 401 N HARDING AVE 404 N SPRINGFIELD AVE 410 N SPRINGFIELD AVE 410 N SPRINGFIELD AVE 411 N AVEN AVE 436 N HAMLIN AVE 436 N HAMLIN AVE 431 N AVERS AVE 431 N AVERS AVE 431 N AVERS AVE 4318 N AVERS AVE 4318 N AVERS AVE 4310 W HURON ST 3844 W OHIO ST 3937 W ONTARIO ST 3937 W ONTARIO ST 3937 W ONTARIO ST 344 N LOCKWOOD AVE 4046 W OHIO ST 344 N LOCKWOOD AVE 514 N AVERS AVE 514 N AVERS AVE 539 N PULLASKI RD 337 N PULLASKI RD 337 N PULLASKI RD 338 W ERIE ST 3950 W OHIO ST 606 N SPRINGFIELD AVE 3951 W ONTARIO ST 3951 W ONTARIO ST 3952 W ERIE ST 557 N CENTRAL AVE 5224 W KINZIE ST 4856 W RACE AVE 4814 W HUBBARD ST 3942 W CHICAGO AVE | Owned by City | POS-2 RS-3 C3-1 PMD 9 RS-3 RS-3 RS-3 RS-3 RS-3 RS-3 RS-3 RS-3 | 37 AUSTIN 37 HUMBOLDT PARK 37 WEST GARFIELD PARK 37 WEST GARFIELD PARK 38 WEST GARFIELD PARK 39 WEST GARFIELD PARK 37 HUMBOLDT PARK 37 AUSTIN 37 AUSTIN 37 HUMBOLDT PARK 37 HUMBOLDT PARK 37 AUSTIN 37 HUMBOLDT PARK 37 HUMBOLDT PARK 37 AUSTIN 37 HUMBOLDT PARK 37 H | Partially Verified Unverified Verified Verified Verified Unverified | 12/1/1998 |
| 16-11-127-048-0000 16-03-429-031-0000 16-11-300-029-0000 16-11-302-009-0000 16-11-302-009-0000 16-11-108-015-0000 16-11-108-015-0000 16-11-108-016-0000 16-11-127-025-0000 16-11-127-025-0000 16-11-127-035-0000 16-11-127-035-0000 16-11-129-032-0000 16-11-129-032-0000 16-11-129-032-0000 16-11-129-032-0000 16-11-139-032-0000 16-11-101-038-0000 16-11-101-038-0000 16-11-101-038-0000 16-11-101-038-0000 16-11-101-038-0000 16-11-101-038-0000 16-11-101-038-0000 16-11-101-038-0000 16-11-108-038-0000 16-11-110-038-0000 16-11-1108-038-0000 16-11-1108-038-0000 16-11-1108-038-0000 16-11-1108-038-0000 16-11-1108-038-0000 16-11-1108-038-0000 16-11-1108-038-0000 16-11-1108-038-0000 16-11-1108-038-0000 16-11-1108-038-0000 16-11-1108-038-0000 16-11-1108-038-0000 16-11-1108-038-0000 16-11-1108-038-0000 16-11-1108-038-0000 16-11-1108-038-0000 16-11-1108-038-0000 16-11-1108-038-0000 16-11-1108-038-0000 16-11-1108-038-0000 16-03-235-038-0000 16-03-235-038-0000 16-03-235-038-0000 16-03-235-038-0000 16-03-235-038-0000 16-03-235-038-0000 16-03-235-038-0000 16-03-235-038-0000 16-03-235-038-0000 16-03-235-038-0000 16-03-235-038-0000 16-03-235-038-0000 16-03-235-038-0000 16-03-235-038-0000 16-03-225-038-0000 | 402 N SPRINGFIELD AVE 4124 W CHICAGO AVE 336 N HARDING AVE 370 N AVERS AVE 375 N AVERS AVE 3935 W ERIE ST 3962 W ERIE ST 3960 W ERIE ST 401 N HARDING AVE 404 N SPRINGFIELD AVE 410 N SPRINGFIELD AVE 410 N SPRINGFIELD AVE 411 N HARDING AVE 436 N HAMLIN AVE 436 N HAMLIN AVE 431 N AVERS AVE 431 N AVERS AVE 431 N AVERS AVE 431 N AVERS AVE 431 N HARDING ST 3912 W HURON ST 3844 W OHIO ST 3937 W ONTARIO ST 916 N HARDING AVE 404 W OHIO ST 344 N LOCKWOOD AVE 4046 W OHIO ST 344 N LOCKWOOD AVE 4050 W OHIO ST 344 N LOCKWOOD AVE 514 N AVERS AVE 339 N PULASKI RD 337 N PULASKI RD 337 N PULASKI RD 337 N PULASKI RD 337 W ORTARIO ST 3957 W ERIE ST 3950 W OHIO ST 560 N SPRINGFIELD AVE 3951 W ONTARIO ST 3957 W ERIE ST 575 N CENTRAL AVE 5224 W KINZIE ST 4856 W RACE AVE 4814 W HUBBARD ST 3942 W CHICAGO AVE 4815 N LARAMIE AVE 3944 W CHICAGO AVE 4816 W CHICAGO AVE | Owned by City | POS-2 RS-3 C3-1 PMD 9 RS-3 RS-3 RS-3 RS-3 RS-3 RS-3 RS-3 RS-3 | 37 AUSTIN 37 HUMBOLDT PARK 37 WEST GARFIELD PARK 37 WEST GARFIELD PARK 37 WEST GARFIELD PARK 37 WEST GARFIELD PARK 37 HUMBOLDT PARK 38 HUMBOLDT PARK 39 HUMBOLDT PARK 31 HUMBOLDT PARK | Partially Verified Unverified Unverified Verified Unverified Verified | 12/1/1998 - 12/1/1998 - 1 |
| 16-11-127-048-0000 16-03-429-031-0000 16-11-302-009-0000 16-11-302-009-0000 16-11-303-006-0000 16-11-108-015-0000 16-11-108-015-0000 16-11-127-025-0000 16-11-127-025-0000 16-11-127-025-0000 16-11-127-025-0000 16-11-127-032-0000 16-11-127-032-0000 16-11-129-032-0000 16-11-129-032-0000 16-11-129-032-0000 16-11-129-032-0000 16-11-129-032-0000 16-11-101-038-0000 16-11-101-038-0000 16-11-101-041-0000 16-11-110-105-0000 16-11-110-105-0000 16-09-202-014-0000 16-09-202-014-0000 16-09-202-014-0000 16-11-108-028-0000 16-11-108-028-0000 16-11-108-028-0000 16-11-108-038-0000 16-11-108-038-0000 16-11-108-038-0000 16-11-108-038-0000 16-11-108-038-0000 16-11-108-038-0000 16-11-108-038-0000 16-11-108-038-0000 16-11-108-038-0000 16-11-108-038-0000 16-11-108-038-0000 16-11-108-038-0000 16-11-108-038-0000 16-11-108-038-0000 16-11-108-038-0000 16-03-235-038-0000 16-03-235-038-0000 16-03-235-038-0000 16-03-235-038-0000 16-03-235-038-0000 16-03-238-038-0000 16-03-238-038-0000 16-03-238-038-0000 16-03-238-038-0000 16-03-238-038-0000 16-03-238-038-0000 16-03-238-038-0000 16-03-238-038-0000 16-03-238-038-0000 16-03-238-038-0000 16-03-238-038-0000 16-03-238-038-0000 16-03-238-038-0000 16-03-238-038-0000 16-03-238-038-0000 | 402 N SPRINGFIELD AVE 4124 W CHICAGO AVE 336 N HARDING AVE 370 N AVERS AVE 375 N AVERS AVE 375 N AVERS AVE 3935 W ERIE ST 3962 W ERIE ST 3960 W ERIE ST 401 N HARDING AVE 404 N SPRINGFIELD AVE 410 N SPRINGFIELD AVE 417 N HARDING AVE 436 N HARDING AVE 436 N HARDING AVE 436 N HARDING AVE 436 N HARDING AVE 4318 N AVERS AVE 518 N AVERS AVE 518 N AVERS AVE 518 N AVERS AVE 51910 W HURON ST 3910 W HURON ST 3917 W ONTARIO ST 3937 W ONTARIO ST 3937 W ONTARIO ST 3937 W ONTARIO ST 3937 W ONTARIO ST 344 N LOCKWOOD AVE 5025 W CHICAGO AVE 4946 W OHIO ST 344 N LOCKWOOD AVE 500 N AVERS AVE 514 N AVERS AVE 514 N AVERS AVE 539 N PULLASKI RD 337 N PULLASKI RD 336 W ERIE ST 557 N CENTRAL AVE 5224 W K HIXIE ST 4856 W RACE AVE 4814 W HUBBARD ST 3942 W CHICAGO AVE 815 N LARAMIE AVE 4314 W LARAMIE AVE 4314 N LARAMIE AVE | Owned by City | POS-2 RS-3 C3-1 PMD 9 RS-3 RS-3 RS-3 RS-3 RS-3 RS-3 RS-3 RS-3 | 37 AUSTIN 37 HUMBOLDT PARK 37 WEST GARFIELD PARK 37 WEST GARFIELD PARK 37 WEST GARFIELD PARK 37 WEST GARFIELD PARK 37 HUMBOLDT PARK 38 HUMBOLDT PARK 39 HUMBOLDT PARK 30 HUMBOLDT PARK 31 HUMBOLD | Partially Verified Unverified Verified Verified Verified Unverified | 12/1/1998 - 12/1/1998 - 12/1/1998 - 12/1/1998 - 12/1/1998 - 12/5/2003 - 7/17/1998 - 4/3/1998 - 4/3/1998 - 5/28/2003 - 5/28/2003 - 11/14/2005 - 3/1/1978 - 3/1/1978 - 11/14/2005 - 8/29/2014 - 10/9/1998 - |
| 16-11-127-048-0000 16-03-429-031-0000 16-13-30-0029-0000 16-11-302-009-0000 16-11-302-009-0000 16-11-303-006-0000 16-11-108-015-0000 16-11-108-016-0000 16-11-127-025-0000 16-11-127-025-0000 16-11-127-025-0000 16-11-127-019-0000 16-11-129-010-0000 16-11-129-010-0000 16-11-129-010-0000 16-11-129-010-0000 16-11-101-010-0000 16-11-101-010-0000 16-11-110-010-0000 16-11-110-010-0000 16-11-110-010-0000 16-11-110-010-0000 16-11-110-010-0000 16-11-110-010-0000 16-11-110-010-0000 16-11-110-010-0000 16-09-210-010-0000 16-09-210-010-0000 16-09-210-010-0000 16-11-100-010-0000 16-11-100-010-0000 16-11-110-010-0000 16-11-110-010-0000 16-11-110-010-0000 16-11-110-010-0000 16-11-110-010-0000 16-11-110-010-0000 16-11-110-010-0000 16-11-110-010-0000 16-11-110-010-0000 16-11-110-010-0000 16-11-110-010-0000 16-11-110-010-0000 16-11-110-010-0000 16-11-110-010-0000 16-11-110-010-0000 16-11-110-010-0000 16-11-110-010-0000 16-11-110-010-0000 16-11-110-010-0000 16-11-110-010-0000 16-11-110-010-0000 16-11-110-010-0000 16-11-110-010-0000 16-11-110-010-0000 16-11-110-010-0000 16-11-110-010-0000 16-11-110-010-0000 16-11-110-010-0000 16-11-110-010-0000 16-11-110-010-0000 16-11-110-010-0000 16-11-110-010-0000 16-11-110-010-0000 16-11-110-010-0000 16-11-110-010-0000 16-11-110-010-0000 16-11-110-010-0000 16-11-110-010-0000 16-11-110-010-0000 16-11-110-010-0000 16-11-110-010-0000 16-11-110-010-0000 16-11-110-010-0000000 16-11-110-010-00000000 16-11-110-010-0000000000 | 402 N SPRINGFIELD AVE 4124 W CHICAGO AVE 336 N HARDING AVE 370 N AVERS AVE 375 N AVERS AVE 3935 W ERIE ST 3962 W ERIE ST 3960 W ERIE ST 401 N HARDING AVE 404 N SPRINGFIELD AVE 410 N SPRINGFIELD AVE 411 N HARDING AVE 436 N HAMLIN AVE 436 N HAMLIN AVE 436 N HAMLIN AVE 451 N AVERS AVE 458 N HAMLIN AVE 518 N AVERS AVE 3918 W HURON ST 3910 W HURON ST 3910 W HURON ST 3937 W ONTARIO ST 916 N HARDING AVE 4944 W OHIO ST 344 N LOCKWOOD AVE 1000 N AVERS AVE 514 N AVERS AVE 514 N AVERS AVE 515 N OHIO ST 360 N SPRINGFIELD AVE 371 N PULASKI RD 371 N PULASKI RD 372 W OHIO ST 573 W ONTARIO ST 574 N OHIO ST 575 N CENTRAL AVE 575 N CE | Owned by City | POS-2 RS-3 C3-1 PMD 9 RS-3 RS-3 RS-3 RS-3 RS-3 RS-3 RS-3 RS-3 | 37 AUSTIN 37 HUMBOLDT PARK 37 WEST GARFIELD PARK 37 WEST GARFIELD PARK 37 WEST GARFIELD PARK 37 WEST GARFIELD PARK 37 HUMBOLDT PARK 38 HUMBOLDT PARK 39 HUMBOLDT PARK 30 HUMBOLDT PARK 31 HUMBOLD | Partially Verified Unverified Verified Unverified Verified Unverified Verified Verified Verified Verified Verified Verified Verified | 12/1/1998 - 12/1/1998 - 1 |
| 16-11-127-048-0000 16-03-429-031-0000 16-11-300-029-0000 16-11-302-009-0000 16-11-302-009-0000 16-11-302-009-0000 16-11-108-015-0000 16-11-108-015-0000 16-11-108-016-0000 16-11-127-025-0000 16-11-127-025-0000 16-11-127-032-0000 16-11-127-032-0000 16-11-129-032-0000 16-11-129-032-0000 16-11-129-032-0000 16-11-139-032-0000 16-11-101-038-0000 16-11-101-038-0000 16-11-101-038-0000 16-11-101-038-0000 16-11-108-038-038-038-038-038-038-038-038-038-0 | 402 N SPRINGFIELD AVE 4124 W CHICAGO AVE 336 N HARDING AVE 375 N AVERS AVE 375 N AVERS AVE 375 N AVERS AVE 3935 W ERIE ST 3962 W ERIE ST 3960 W ERIE ST 401 N HARDING AVE 404 N SPRINGFIELD AVE 410 N SPRINGFIELD AVE 410 N SPRINGFIELD AVE 411 N HARDING AVE 436 N HAMLIN AVE 436 N HAMLIN AVE 431 N AVERS AVE 438 N HAMLIN AVE 518 N AVERS AVE 3918 W HURON ST 3918 W HURON ST 3947 W ONTARIO ST 3937 W ONTARIO ST 916 N HARDING AVE 5025 W CHICAGO AVE 4946 W OHIO ST 344 N LOCKWOODD AVE 1000 N AVERS AVE 514 N AVERS AVE 339 N PULLASKI RD 337 W ONTARIO ST 3957 W ERIE ST 3950 W OHIO ST 560 N SPRINGFIELD AVE 3951 W ONTARIO ST 3957 W ERIE ST 3950 W OHIO ST 4856 W RACE AVE 4816 W HUBBARD ST 3942 W CHICAGO AVE 4816 N HARDING ST 3942 W CHICAGO AVE 4816 N HARDING ST 3947 W ERIE ST 4856 W RACE AVE 4816 W HUBBARD ST 3942 W CHICAGO AVE 4816 N LARAMIE AVE 4816 W CORTEZ ST 1249 N LAVERGINE AVE 4818 W CHICAGO AVE 4818 N LARAMIE AVE 4818 W CHICAGO AVE 4818 N LARAMIE AVE 4818 W FERDINAND ST 3848 W LAKE ST | Owned by City | POS-2 RS-3 C3-1 PMD 9 RS-3 RS-3 RS-3 RS-3 RS-3 RS-3 RS-3 RS-3 | 37 AUSTIN 37 HUMBOLDT PARK 37 WEST GARFIELD PARK 37 WEST GARFIELD PARK 37 WEST GARFIELD PARK 37 WEST GARFIELD PARK 38 HUMBOLDT PARK 38 HUMBOLDT PARK 37 HUMBOLDT PARK 38 HUMBOLDT PARK 39 HUMBOLDT PARK 30 HUMBOLDT PARK 30 HUMBOLDT PARK 30 HUMBOLDT PARK 31 HUMBOLD | Partially Verified Unverified Unverified Verified Unverified Verified | 12/1/1998 - 12/1/1998 - 12/1/1998 - 12/1/1998 - 12/1/1998 - 12/5/2003 - 7/17/1998 - 4/3/1998 - 4/3/1998 - 5/28/2003 - 5/28/2003 - 11/14/2005 - 3/1/1978 - 3/1/1978 - 11/14/2005 - 8/29/2014 - 10/9/1998 - |
| 16-11-127-048-0000 16-03-429-031-0000 16-13-30-0029-0000 16-11-302-009-0000 16-11-302-009-0000 16-11-303-006-0000 16-11-108-015-0000 16-11-108-016-0000 16-11-127-025-0000 16-11-127-025-0000 16-11-127-025-0000 16-11-127-019-0000 16-11-129-010-0000 16-11-129-010-0000 16-11-129-010-0000 16-11-129-010-0000 16-11-101-010-0000 16-11-101-010-0000 16-11-110-010-0000 16-11-110-010-0000 16-11-110-010-0000 16-11-110-010-0000 16-11-110-010-0000 16-11-110-010-0000 16-11-110-010-0000 16-11-110-010-0000 16-09-210-010-0000 16-09-210-010-0000 16-09-210-010-0000 16-11-100-010-0000 16-11-100-010-0000 16-11-110-010-0000 16-11-110-010-0000 16-11-110-010-0000 16-11-110-010-0000 16-11-110-010-0000 16-11-110-010-0000 16-11-110-010-0000 16-11-110-010-0000 16-11-110-010-0000 16-11-110-010-0000 16-11-110-010-0000 16-11-110-010-0000 16-11-110-010-0000 16-11-110-010-0000 16-11-110-010-0000 16-11-110-010-0000 16-11-110-010-0000 16-11-110-010-0000 16-11-110-010-0000 16-11-110-010-0000 16-11-110-010-0000 16-11-110-010-0000 16-11-110-010-0000 16-11-110-010-0000 16-11-110-010-0000 16-11-110-010-0000 16-11-110-010-0000 16-11-110-010-0000 16-11-110-010-0000 16-11-110-010-0000 16-11-110-010-0000 16-11-110-010-0000 16-11-110-010-0000 16-11-110-010-0000 16-11-110-010-0000 16-11-110-010-0000 16-11-110-010-0000 16-11-110-010-0000 16-11-110-010-0000 16-11-110-010-0000 16-11-110-010-0000 16-11-110-010-0000 16-11-110-010-0000000 16-11-110-010-00000000 16-11-110-010-0000000000 | 402 N SPRINGFIELD AVE 4124 W CHICAGO AVE 336 N HARDING AVE 370 N AVERS AVE 375 N AVERS AVE 3935 W ERIE ST 3962 W ERIE ST 3960 W ERIE ST 401 N HARDING AVE 404 N SPRINGFIELD AVE 410 N SPRINGFIELD AVE 411 N HARDING AVE 436 N HAMLIN AVE 436 N HAMLIN AVE 436 N HAMLIN AVE 451 N AVERS AVE 458 N HAMLIN AVE 518 N AVERS AVE 3918 W HURON ST 3910 W HURON ST 3910 W HURON ST 3937 W ONTARIO ST 916 N HARDING AVE 4944 W OHIO ST 344 N LOCKWOOD AVE 1000 N AVERS AVE 514 N AVERS AVE 514 N AVERS AVE 515 N OHIO ST 360 N SPRINGFIELD AVE 371 N PULASKI RD 371 N PULASKI RD 372 W OHIO ST 573 W ONTARIO ST 574 N OHIO ST 575 N CENTRAL AVE 575 N CE | Owned by City | POS-2 RS-3 C3-1 PMD 9 RS-3 RS-3 RS-3 RS-3 RS-3 RS-3 RS-3 RS-3 | 37 AUSTIN 37 HUMBOLDT PARK 37 WEST GARFIELD PARK 37 WEST GARFIELD PARK 37 WEST GARFIELD PARK 37 WEST GARFIELD PARK 37 HUMBOLDT PARK 38 HUMBOLDT PARK 39 HUMBOLDT PARK 30 HUMBOLDT PARK 31 HUMBOLD | Partially Verified Unverified Verified Unverified Verified Unverified Verified Verified Verified Verified Verified Verified Verified | 12/1/1998 - 12/1/1998 - 12/1/1998 - 12/1/1998 - 12/1/1998 - 12/5/2003 - 7/17/1998 - 4/3/1998 - 4/3/1998 - 5/28/2003 - 5/28/2003 - 11/14/2005 - 3/1/1978 - 3/1/1978 - 11/14/2005 - 8/29/2014 - 10/9/1998 - |
| 16-11-127-048-0000 16-03-429-031-0000 16-11-302-009-0000 16-11-302-009-0000 16-11-302-009-0000 16-11-108-015-0000 16-11-108-015-0000 16-11-108-015-0000 16-11-127-025-0000 16-11-127-025-0000 16-11-127-025-0000 16-11-127-019-0000 16-11-129-01-0000 16-11-129-01-0000 16-11-129-01-0000 16-11-129-024-0000 16-11-129-024-0000 16-11-129-024-0000 16-11-110-1041-0000 16-11-110-1041-0000 16-11-110-1041-0000 16-11-110-105-0000 16-11-110-105-0000 16-09-024-025-0000 16-09-024-025-0000 16-09-034-0000 16-11-101-0000 16-11-101-0000 16-11-101-0000 16-11-101-0000 16-11-101-0000 16-11-101-0000 16-11-101-0000 16-11-101-0000 16-11-101-0000 16-11-101-00000 16-11-101-0000 16-11-101-0000 16-11-101-0000 16-11-101-0000 16-11-101-0000 16-11-101-0000 16-11-101-0000 16-11-101-00000 16-11-101-000000 16-11-101-003-0000 16-11-101-003-0000 16-11-101-003-0000 16-11-101-003-0000 16-09-124-013-0000 16-09-124-013-0000 16-09-124-013-0000 16-09-124-013-0000 16-09-124-013-0000 16-09-124-013-0000 16-09-123-033-0000 16-09-223-033-0000 16-09-222-033-0000 16-09-222-033-0000 16-09-222-033-0000 16-09-222-033-0000 16-09-222-033-0000 16-09-222-033-0000 16-09-222-033-0000 16-09-222-033-0000 16-09-222-033-0000 16-09-222-033-0000 16-09-222-033-0000 16-09-222-033-0000 16-09-222-033-0000 16-09-222-033-0000 16-09-222-033-0000 16-09-222-033-0000 16-09-222-033-0000 16-09-222-033-0000 16-09-222-033-0000 16-09-222-033-0000 16-09-222-033-0000 16-09-222-033-0000 16-09-222-033-0000 16-09-222-033-0000 16-09-222-033-0000 16-09-222-033-0000 16-09-222-033-0000 16-09-222-033-0000 16-09-222-033-0000 16-09-222-033-0000 16-09-222-033-0000 16-09-222-033-0000 | 402 N SPRINGFIELD AVE 4124 W CHICAGO AVE 336 N HARDING AVE 370 N AVERS AVE 375 N AVERS AVE 375 N AVERS AVE 3935 W ERIE ST 3962 W ERIE ST 3960 W ERIE ST 401 N HARDING AVE 404 N SPRINGFIELD AVE 410 N SPRINGFIELD AVE 417 N HARDING AVE 436 N HARDING AVE 436 N HARDING AVE 436 N HARDING AVE 436 N HARDING ST 3919 W HURON ST 3919 W HURON ST 3919 W HURON ST 3937 W ONTARIO ST 3937 W ONTARIO ST 3937 W ONTARIO ST 3937 W ONTARIO ST 3947 W ONTARIO ST 3948 W OHIO ST 344 N LOCKWODD AVE 1000 N AVERS AVE 514 N AVERS AVE 514 N AVERS AVE 514 N AVERS AVE 519 W OHIO ST 500 N OHIO ST 500 N AVERS AVE 514 N AVERS AVE 515 N CENTRAL RD 3937 P PULASKI RD 3937 W ONTARIO ST 3957 W CRIES ST 557 N CENTRAL AVE 3951 W ONTARIO ST 3957 W ERIE ST 557 N CENTRAL AVE 3951 W ONTARIO ST 3957 W ERIE ST 557 N CENTRAL AVE 3951 W ONTARIO ST 3952 W ERIE ST 557 N CENTRAL AVE 4316 W HURBEARD ST 3954 W CHICAGO AVE 4816 W HURBEARD ST 3942 W CHICAGO AVE 4815 N LARAMIE AVE 4918 W FERDINAND ST 3848 W LAKE ST 3860 W LAKE ST | Owned by City | POS-2 RS-3 C3-1 PMD 9 RS-3 RS-3 RS-3 RS-3 RS-3 RS-3 RS-3 RS-3 | 37 AUSTIN 37 HUMBOLDT PARK 37 WEST GARFIELD PARK 37 WEST GARFIELD PARK 37 WEST GARFIELD PARK 37 WEST GARFIELD PARK 37 HUMBOLDT PARK 38 HUMBOLDT PARK 39 HUMBOLDT PARK 30 HUMBOLDT PARK 30 HUMBOLDT PARK 30 HUMBOLDT PARK 31 HUMBOLDT PARK 31 HUMBOLDT PARK 31 HUMBOLDT PARK 32 HUMBOLDT PARK 33 HUMBOLDT PARK 34 HUMBOLDT PARK 36 HUMBOLDT PARK 37 HUMBOLDT PARK 38 HUMBOLDT PARK 39 HUMBOLDT PARK 30 HUMBOLDT PARK 31 HUMBOLD | Partially Verified Unverified Unverified Verified Unverified Verified Verified Verified Verified Verified Verified Verified Verified | 12/1/1998 - 12/1/1998 - 12/1/1998 - 12/1/1998 - 12/1/1998 - 6/13/1987 - 12/5/2003 - 7/17/1998 - 4/3/1998 - 3/1/1978 - 3/1/1978 - 11/14/2005 - 8/29/2014 - 10/9/1998 - 6/20/1978 - |

| | | | | | | =/+=/+000 |
|------------------------------------------|------------------------------------------|------------------------------------|-----------------|------------------------------------------------|--------------------------------------------|-----------------------------|
| 16-11-300-027-0000 16-11-302-011-0000 | 346 N HARDING AVE 364 N AVERS AVE | Owned by City - Owned by City - | PMD 9 RS-3 | 37 WEST GARFIELD PARK 37 WEST GARFIELD PARK | Verified Unverified - | 7/17/1998 - |
| 16-11-302-011-0000 | 652 N SPRINGFIELD AVE | Owned by City - | RS-3 | 37 HUMBOLDT PARK | Unverified - | - |
| 16-11-126-021-0000 | 414 N HARDING AVE | Owned by City - | RS-3 | 37 HUMBOLDT PARK | Unverified - | - |
| 16-11-127-020-0000 | 413 N HARDING AVE | Owned by City - | RS-3 | 37 HUMBOLDT PARK | Unverified - | - |
| 16-11-126-020-0000 | 416 N HARDING AVE | Owned by City - | RS-3 | 37 HUMBOLDT PARK | Unverified - | - |
| 16-11-126-019-0000 | 418 N HARDING AVE | Owned by City - | RS-3 | 37 HUMBOLDT PARK | Unverified - | - |
| 16-11-129-035-0000 | 428 N HAMLIN AVE | Owned by City - | RT-4 | 37 HUMBOLDT PARK | Unverified - | - |
| 16-11-129-033-0000 | 432 N HAMLIN AVE | Owned by City - | RT-4 | 37 HUMBOLDT PARK | Unverified - | - |
| 16-11-119-036-0000 | 522 N SPRINGFIELD AVE | Owned by City | RS-3 | 37 HUMBOLDT PARK | Unverified - | - |
| 16-11-112-001-0000 | 3859 W HURON ST | Owned by City - | RS-3 C1-1 | 37 HUMBOLDT PARK | Unverified - Unverified - | - |
| 16-11-101-008-0000 16-11-102-001-0000 | 3907 W CHICAGO AVE 3853 W CHICAGO AVE | Owned by City - Owned by City - | C1-1 | 37 HUMBOLDT PARK 37 HUMBOLDT PARK | Unverified - | - |
| 16-11-102-001-0000 | 3838 W OHIO ST | Owned by City - | RS-3 | 37 HUMBOLDT PARK | Unverified - | - |
| 16-02-325-044-0000 | 815 N PULASKI RD | Owned by City - | B3-1 | 37 HUMBOLDT PARK | Unverified - | _ |
| 16-09-102-030-0000 | 5414 W HURON ST | Owned by City - | RS-3 | 37 AUSTIN | Unverified - | - |
| 16-04-414-029-0000 | 1020 N CICERO AVE | Owned by City - | C1-1 | 37 AUSTIN | Unverified - | - |
| 16-09-214-043-0000 | 650 N LAMON AVE | Owned by City - | RS-3 | 37 AUSTIN | Partially Verified - | = |
| 16-09-230-017-0000 | 4915 W HUBBARD ST | Owned by City - | RS-3 | 37 AUSTIN | Unverified - | - |
| 16-03-419-020-0000 | 4209 W WALTON ST | Owned by City - | RS-3 | 37 HUMBOLDT PARK | Unverified - | - |
| 16-09-207-020-0000 | 4846 W HURON ST | Owned by City - | RS-3 | 37 AUSTIN | Unverified - | - |
| 16-04-400-042-0000 | 5139 W DIVISION ST | Owned by City - | B3-1 | 37 AUSTIN | Unverified - | = |
| 13-33-309-009-0000 | 1830 N LATROBE AVE | Owned by City - | M1-1 | 37 AUSTIN | Unverified - | - |
| 16-09-221-008-0000 | 4837 W OHIO ST | Owned by City - | RS-3 | 37 AUSTIN | Unverified - | - |
| 16-09-230-011-0000 16-09-216-012-0000 | 4931 W HUBBARD ST 531 N LARAMIE AVE | Owned by City - Owned by City - | RS-3 RS-3 | 37 AUSTIN 37 AUSTIN | Unverified - Partially Verified - | = |
| 16-09-212-002-0000 | 4853 W HURON ST | Owned by City - | RS-3 | 37 AUSTIN | Unverified - | - |
| 16-09-230-010-0000 | 4933 W HUBBARD ST | Owned by City - | RS-3 | 37 AUSTIN | Unverified - | |
| 16-03-312-023-0000 | 909 N CICERO AVE | Owned by City - | M1-2 | 37 AUSTIN | Partially Verified - | = |
| 16-09-116-042-0000 | 546 N LOCKWOOD AVE | Owned by City - | RS-3 | 37 AUSTIN | Unverified - | - |
| 16-09-116-046-0000 | 543 N LONG AVE | Owned by City - | RS-3 | 37 AUSTIN | Unverified - | - |
| 16-09-229-016-0000 | 4815 W FERDINAND ST | Owned by City - | RS-3 | 37 AUSTIN | Unverified - | - |
| 16-04-326-010-0000 | 822 N PINE AVE | Owned by City - | RS-3 | 37 AUSTIN | Unverified - | = |
| 16-09-221-033-0000 | 4816 W RACE AVE | Owned by City - | RS-3 | 37 AUSTIN | Unverified - | - |
| 16-09-208-006-0000 | 639 N LARAMIE AVE | Owned by City - | RS-3 | 37 AUSTIN | Unverified - | - |
| 16-09-228-006-0000 | 4943 W FERDINAND ST | Owned by City - | RS-3 | 37 AUSTIN | Unverified - | - |
| 16-09-226-017-0000 | 403 N LECLAIRE AVE | Owned by City - | RS-3 | 37 AUSTIN | Unverified - | = |
| 16-09-221-021-0000 | 4850 W RACE AVE | Owned by City - | RS-3 | 37 AUSTIN | Partially Verified - | - |
| 16-09-228-007-0000 | 4941 W FERDINAND ST | Owned by City - | RS-3 | 37 AUSTIN | Unverified - | - |
| 16-09-231-005-0000 | 4847 W HUBBARD ST | Owned by City - | RS-3 | 37 AUSTIN | Unverified - | - |
| 16-09-227-020-0000 | 438 N LAVERGNE AVE | Owned by City - | RS-3 | 37 AUSTIN | Unverified - | - |
| 16-09-302-026-0000 | 5404 W FULTON ST | Owned by City - | RS-3 RS-3 | 37 AUSTIN | Partially Verified - Unverified - | - |
| 16-04-421-019-0000 16-09-221-032-0000 | 4901 W WALTON ST 4820 W RACE AVE | Owned by City - Owned by City - | RS-3 | 37 AUSTIN 37 AUSTIN | Unverified - | - |
| 16-04-305-012-0000 | 1121 N LOREL AVE | Owned by City - | RS-2 | 37 AUSTIN | Unverified - | _ |
| 16-09-230-020-0000 | 4909 W HUBBARD ST | Owned by City - | RS-3 | 37 AUSTIN | Unverified - | = |
| 16-09-231-006-0000 | 4845 W HUBBARD ST | Owned by City - | RS-3 | 37 AUSTIN | Unverified - | - |
| 16-09-117-040-0000 | 554 N LARAMIE AVE | Owned by City - | RS-3 | 37 AUSTIN | Unverified - | - |
| 16-02-309-032-0000 | 1004 N HARDING AVE | Owned by City - | RS-3 | 37 HUMBOLDT PARK | Unverified - | = |
| 16-09-230-008-0000 | 4939 W HUBBARD ST | Owned by City - | RS-3 | 37 AUSTIN | Unverified - | - |
| 16-02-326-039-0000 | 3912 W CHICAGO AVE | Owned by City - | B3-1 | 37 HUMBOLDT PARK | Unverified - | - |
| 16-09-221-020-0000 | 4852 W RACE AVE | Owned by City - | RS-3 | 37 AUSTIN | Unverified - | - |
| 16-04-313-023-0000 | 1040 N LOCKWOOD AVE | Owned by City - | RS-2 | 37 AUSTIN | Unverified - | = |
| 16-09-222-011-0000 | 4929 W RACE AVE | Owned by City - | RS-3 | 37 AUSTIN | Unverified - | = |
| 16-09-220-018-0000 | 4915 W OHIO ST | Owned by City - | RS-3 | 37 AUSTIN | Unverified - | - |
| 16-09-218-033-0000 | 526 N LAWLER AVE | Owned by City | RS-3 | 37 AUSTIN | Unverified - | - |
| 16-02-326-008-0000 | 839 N HARDING AVE | Owned by City - | RS-3 | 37 HUMBOLDT PARK | Unverified - | - |
| 16-09-301-008-0000 16-09-221-026-0000 | 323 N PINE AVE 4836 W RACE AVE | Owned by City - Owned by City - | RS-3 RS-3 | 37 AUSTIN 37 AUSTIN | Unverified - Partially Verified - | - |
| 16-04-400-008-0000 | 5137 W DIVISION ST | Owned by City - | B3-1 | 37 AUSTIN | Unverified - | |
| 16-03-430-028-0000 | 824 N KEYSTONE AVE | Owned by City - | RS-3 | 37 HUMBOLDT PARK | Unverified - | - |
| 16-09-207-023-0000 | 4838 W HURON ST | Owned by City - | RS-3 | 37 AUSTIN | Unverified - | - |
| 16-09-119-015-0000 | 5324 W FERDINAND ST | Owned by City - | RS-3 | 37 AUSTIN | Unverified - | - |
| 16-04-325-002-0000 | 5467 W IOWA ST | Owned by City - | RS-2 | 37 AUSTIN | Unverified - | = |
| 16-04-428-008-0000 | 4839 W IOWA ST | Owned by City - | RS-3 | 37 AUSTIN | Unverified - | = |
| 16-02-310-001-0000 | 1055 N HARDING AVE | Owned by City - | RS-3 | 37 HUMBOLDT PARK | Partially Verified - | - |
| 16-04-130-043-0000 | 5400 W DIVISION ST | Owned by City - | B3-1 | 37 AUSTIN | Unverified - | - |
| 16-09-222-023-0000 | 4954 W FERDINAND ST | Owned by City - | RS-3 | 37 AUSTIN | Unverified - | - |
| 16-09-113-023-0000 | 646 N LARAMIE AVE | Owned by City - | RS-3 | 37 AUSTIN | Unverified - | = |
| 16-09-120-019-0000 | 5248 W FERDINAND ST | Owned by City - | RS-3 | 37 AUSTIN | Unverified - | - |
| 16-09-216-014-0000 | 527 N LARAMIE AVE | Owned by City - | RS-3 | 37 AUSTIN | Unverified - | - |
| 16-04-422-033-0000 13-18-409-081-0000 | 4818 W IOWA ST 4015 N OAK PARK AVE | Owned by City - Owned by City - | RS-3 PD 1390 | 37 AUSTIN 38 DUNNING | Partially Verified - Partially Verified | 11/14/2008 - |
| 13-18-409-081-0000 | 6610 W IRVING PARK RD | Owned by City - | C2-1 | 38 DUNNING 38 DUNNING | Unverified - | 11/14/2008 - |
| 13-02-300-010-8001 | 3601 W PETERSON AVE | Owned by City Y | PD 184 | 39 NORTH PARK | Unverified - | |
| 13-11-403-058-0000 | 3411 W FOSTER AVE | Owned by City - | B1-2 | 39 NORTH PARK | Unverified - | - |
| 13-01-311-013-0000 | 5900 N LINCOLN AVE | Owned by City - | RM-5 | 40 WEST RIDGE | Partially Verified - | - |
| 13-01-311-011-0000 | 5906 N LINCOLN AVE | Owned by City - | RM-5 | 40 WEST RIDGE | Partially Verified - | - |
| 13-01-311-010-0000 | 5910 N LINCOLN AVE | Owned by City - | RM-5 | 40 WEST RIDGE | Partially Verified - | = |
| 13-01-311-012-0000 | 5904 N LINCOLN AVE | Owned by City - | RM-5 | 40 WEST RIDGE | Partially Verified - | - |
| 17-03-229-007-0000 | 10 E CHICAGO AVE | Owned by City - | DX-12 | 42 NEAR NORTH SIDE | Unverified - | - |
| 16-16-104-023-0000 | 53 W MONROE ST | Owned by City - | PD 176 | 42 LOOP | Unverified - | - |
| 16-12-323-028-0000 | 134 W LAKE ST | Owned by City - | PD 297 | 42 LOOP | Unverified - | - |
| 16-12-323-029-0000 | 128 W LAKE ST | Owned by City - | PD 297 | 42 LOOP | Unverified - | - |
| 17-03-229-006-0000 | 10 E CHICAGO AVE | Owned by City - | DX-12 | 42 NEAR NORTH SIDE | Unverified - | = |
| 17-09-335-002-0000 17-16-226-008-0000 | 421 W WASHINGTON ST 308 S WACKER DR | Owned by City - Owned by City - | PD DC-16 | 42 NEAR WEST SIDE 42 LOOP | Unverified - Unverified - | - |
| 17-16-226-008-0000 | 2 W MADISON ST | Owned by City - | DX-16 | 42 LOOP 42 LOOP | Partially Verified - | - |
| 20-10-119-002-0000 | 507 S WABASH AVE | Owned by City - | PD 1144 | 42 LOOP 42 LOOP | Partially Verified - | - |
| 17-10-135-016-0000 | 229 N STATE ST | Owned by City - | DX-16 | 42 LOOP | Partially Verified - | - |
| 14-33-132-031-0000 | 2067 N LINCOLN AVE | Owned by City - | PD 95 | 43 LINCOLN PARK | Unverified - | - |
| 14-33-318-055-0000 | 516 W EUGENIE ST | Owned by City - | RM-5 | 43 LINCOLN PARK | Partially Verified - | - |
| 14-20-228-026-0000 | 940 W ADDISON ST | Owned by City - | B3-3 | 44 LAKE VIEW | Partially Verified - | - |
| 14-20-324-024-0000 | 1501 W SCHOOL ST | Owned by City Y | RT-3.5 | 44 LAKE VIEW | Partially Verified - | = |
| 14-20-323-076-0000 | 1225 W HENDERSON ST | Owned by City - | RT-3.5 | 44 LAKE VIEW | Unverified - | - |
| 13-16-106-039-0000 | 5201 W LAWRENCE AVE | Owned by City - | PD 1364 | 45 PORTAGE PARK | Unverified - | - |
| 13-09-332-001-0000 | 4837 N LIPPS AVE | Owned by City Y | B3-2 | 45 JEFFERSON PARK | Verified | 6/30/1905 - |
| 13-33-408-001-0000 | 5159 N MONITOR AVE | Owned by City - | RS-2 | 45 JEFFERSON PARK | Unverified - | |
| 14-08-414-040-0000 | 1125 W LAWRENCE AVE | Owned by City Y | B3-5 | 46 UPTOWN | Verified Verified | 1/10/1955 - |
| 14-08-414-039-0000 14-18-402-054-0000 | 4819 N BROADWAY 4222 N RAVENSWOOD AVE | Owned by City Y Owned by City - | B3-5 RS-3 | 46 UPTOWN 47 NORTH CENTER | Verified Verified | 1/27/1954 - 11/26/1996 - |
| 354 0000 | | | | | | 11,20,1550 |

| 14-05-322-013-0000 | 5700 N RIDGE AVE | Owned by City | - | B1-2 | 48 EDGEWATER | Unverified - | - |
|--------------------|-----------------------|---------------|---|------|----------------|----------------------|---|
| 11-30-404-024-0000 | 7500 N ASHLAND AVE | Owned by City | - | C1-3 | 49 ROGERS PARK | Unverified - | - |
| 11-32-404-004-0000 | 1045 W ALBION AVE | Owned by City | - | RS-1 | 49 ROGERS PARK | Unverified - | - |
| 11-32-404-006-0000 | 1041 W ALBION AVE | Owned by City | - | RS-1 | 49 ROGERS PARK | Unverified - | - |
| 11-31-212-009-0000 | 1721 W GREENLEAF AVE | Owned by City | Υ | RT-4 | 49 ROGERS PARK | Partially Verified - | - |
| 11-32-400-034-0000 | 1054 W COLUMBIA AVE | Owned by City | - | RT-4 | 49 ROGERS PARK | Unverified - | - |
| 11-32-404-005-0000 | 1043 W ALBION AVE | Owned by City | - | RS-1 | 49 ROGERS PARK | Unverified - | - |
| 11-32-404-007-0000 | 1039 W ALBION AVE | Owned by City | - | RS-1 | 49 ROGERS PARK | Unverified - | - |
| 11-30-205-003-0000 | 1816 W JUNEWAY TER | Owned by City | - | C2-3 | 49 ROGERS PARK | Partially Verified - | - |
| 11-32-400-016-0000 | 1049 W PRATT BLVD | Owned by City | - | RT-4 | 49 ROGERS PARK | Partially Verified - | - |
| 10-25-316-022-0000 | 7201 N KEDZIE AVE | Owned by City | - | B1-1 | 50 WEST RIDGE | Unverified - | - |
| 10-36-228-040-0000 | 2602 W PRATT BLVD | Owned by City | - | RS-3 | 50 WEST RIDGE | Unverified - | - |
| 10-36-424-033-0000 | 6435 N CALIFORNIA AVE | Owned by City | Υ | B3-2 | 50 WEST RIDGE | Unverified - | - |
| 10-36-228-041-0000 | 2600 W PRATT BLVD | Owned by City | - | RS-3 | 50 WEST RIDGE | Unverified - | - |
| 10-36-325-011-0000 | 6444 N FRANCISCO AVE | Owned by City | - | RT-4 | 50 WEST RIDGE | Unverified - | - |
| | | | | | | | |
| | | | | | | | |



DEPARTMENT OF PLANNING AND DEVELOPMENT CITY OF CHICAGO

MEMORANDUM

To: The Honorable Pat Dowell

Chairman, Committee on the Budget and Government Operations

From: Maurice D. Cox

Commissioner

Department of Planning and Development

CC: Tiffany Sostrin

Mayor's Office of Intergovernmental Affairs

Date: November 18, 2019

Re: Request for Information from Annual Appropriation Committee Hearing

ID#: 54-03 MBE WBE

The attached information is in response to questions posed at our department's hearing on November 7, 2019 to discuss the proposed 2020 budget.

Alderman Hairston asked for a breakdown of MBE/WBE spend for contracts.

As requested, attached please find an updated MBE/WBE spend breakdown.

These numbers represent housing and economic development project construction spending for 2016 through Sept 2019. All of the numbers are made up of construction hard costs and are based on final close out expenditures for Multi-Family, TIF and Land Sales. These values represent final contract amounts over multiple years and up to Sept 30, 2019. Please note, the 2019 M/WBE spending for Multi-Family Housing projects is not reflected in this data because the Department of Housing (DOH) began administering it as of the first of the year. It is being provided to you under a separate submission for DOH.

As always, please let me know if you have any further questions.

CITY OF CHICAGO DEPARTMENT OF PLANNING AND DEVELOPMENT MBE DATA

2019 SUMMARY @ Jan 1 thru Sept 30, 2019

MBE ETHNICITY

| MBE ETHNICITY | | | | | | |
|-------------------------------------------|----|----------------------------------------------|----------------------------------------------|----------------------------|-------|----------|
| PROJECT NAME/MBE SUB NAME | | MBE % DAL/ACTUAL % ACHIEVED/ CONTRACT AMOUNT | AF | FRICAN AMERICAN AMOUNT | ASIAN | HISPANIC |
| RUSH UNIVERSITY MEDICAL CENTER | | 24.0/24.4 | | | | |
| NOSTI GIVIVENSITI MEDICAE CENTER | \$ | 542,355,000 | | | | |
| 1st Priority Elevator Co. | Ą | 342,333,000 | ¢. | 2 002 054 00 | | |
| A&L Products&Services | | | \$ | 2,982,951.80 268,123.72 | | |
| | | | \$ | 16,702.52 | | |
| Abby Supply | | | φ | 507,595.00 | | |
| Able Fuel Oil, Inc, Agee International | | | Φ | 884,248.00 | | |
| Ashlaur Construction | | | Φ | 7,514.78 | | |
| Bo-Berg Communications | | | Φ | 985,568.00 | | |
| <u> </u> | | | Φ | 1,173,900.00 | | |
| Bonaparte Brown & Momen | | | φ | 6,006,435.32 | | |
| Continental Painting & Decorating | | | φ | 1,146,437 | | |
| Diamond Waste and Recycling | | | φ | 15,575 | | |
| Dynamic Wrecking & Excav. | | | \$ \$ \$ \$ \$ \$ \$ \$ \$ \$ \$ \$ \$ \$ \$ | 33,947 | | |
| Evans Electric | | | \$ | 3,569,517 | | |
| Express Electric | | | \$ | 10,040,778 | | |
| Foster Electric | | | \$ | 2,354,354 | | |
| Garth Building Products | | | Ψ | 1931709.32 | | |
| Glass Designers, Inc. | | | | 89242 | | |
| II in One Contractors, Inc. | | | \$ | 4,457,686 | | |
| JSR Enterprises | | | \$ \$ \$ | 2,978,854 | | |
| Jewel Construction | | | \$ | 9,296 | | |
| Leeway Contractors, Inc. | | | • | 55142.67 | | |
| MSM Solutions | | | \$ | 742,396 | | |
| Namat Construction | | | \$ | 182,884.55 | | |
| Oakley Construction | | | \$ | 9,615,949 | | |
| Profasts | | | \$ | 251,241 | | |
| Professional Elevator Services | | | \$ \$ \$ \$ \$ \$ | 42,244 | | |
| Ross Mechanical | | | \$ | 250,837.00 | | |
| Sandsmith Construction | | | \$ | 3,532 | | |
| Terrell Materials | | | \$ | 1,224,591 | | |

CITY OF CHICAGO DEPARTMENT OF PLANNING AND DEVELOPMENT MBE DATA

2019 SUMMARY @ Jan 1 thru Sept 30, 2019

MBE ETHNICITY

| MBE ETHNICITY | | | | | | | |
|---------------------------------|-----------------------------------------------|----------------|---------------------------|-------------------------------|-----------|-----|-----------|
| PROJECT NAME/MBE SUB NAME | MBE % GOAL/ACTUAL % ACHIEVED/ CONTRACT AMOUNT | AF | FRICAN AMERICAN AMOUNT | | ASIAN | | HISPANIC |
| Tri-Star Supply, Inc. | | \$ | 5,464,727 | | | | |
| US Architectural Glass & Metal | | \$ | 733,350 | | | | |
| Unique Casework Installation | | \$ \$ \$ | 98,190 | | | | |
| Virmac Services, Inc. | | \$ | 758,266 | | | | |
| Ampere Electric | | | | \$ | 5,402,384 | | |
| Black Dog Petroleum | | | | \$ | 37,832 | | |
| Chakra, Inc | | | | \$ \$ \$ \$ \$ \$ \$ \$ \$ \$ | 928,593 | | |
| Sachi, Inc. | | | | \$ | 1,547,572 | | |
| Electro Kinectics | | | | \$ | 110,482 | | |
| Nak-Man Corporation | | | | \$ | 3,125,800 | | |
| Pace Systems | | | | \$ | 2,154,476 | | |
| Martinez Pre-Cast | | | | \$ | 2,372,009 | | |
| Ram Fire Protection | | | | \$ | 123,354 | | |
| Strut & Fastner Supply | | | | \$ | 6,863 | | |
| ACCH, Inc. | | | | | | \$ | 239,945 |
| Alliance Companies | | | | | | \$ | 7,351,745 |
| Araiza Corporation | | | | | | \$ | 420,676 |
| Achitectural Systems, Inc. | | | | | | \$ | 129,672 |
| ASC Insulation & Fireproofing | | | | | | \$ | 1,231,360 |
| Chicago Construction | | | | | | \$ | 47,576 |
| Chicago United Industries | | | | | | \$ | 522,504 |
| City Lights | | | | | | \$ | 255,738 |
| Corsico Construction | | | | | | \$ | 218,855 |
| Cutting Edge Electric | | | | | | \$ | 652,534 |
| Dekayo Corporation | | | | | | \$ | 1,195 |
| Delgado Erectors | | | | | | \$ | 7,744,213 |
| Diversified General Contractors | | | | | | \$ | 6,790,901 |
| DTI of Illinois | | | | | | \$ | 332,346 |
| Durango Painting | | | | | | *** | 271,207 |
| Elston Matetials | | | | | | \$ | 131,702 |
| Escarpita Construction | | | | | | \$ | 3,046,797 |

CITY OF CHICAGO DEPARTMENT OF PLANNING AND DEVELOPMENT MBE DATA

2019 SUMMARY @ Jan 1 thru Sept 30, 2019

MBE ETHNICITY

| MBE ETHNICITY | | | | | |
|--------------------------------------|----------------------------------------|------------------|---------------|-------------|------------|
| | MBE % GOAL/ACTUAL % ACHIEVED/ CONTRACT | AFRICAN AMERICAN | | | |
| PROJECT NAME/MBE SUB NAME | AMOUNT | AMOUNT | ASIAN | | HISPANIC |
| Fulletron Industrial Supply | | | | \$ | 2,799,172 |
| GG Connections | | | | \$ | 1,161 |
| Galaxy | | | | | 17,020 |
| Garco Enterprises | | | | \$ | 7,423,579 |
| H & P Contractor, Inc. | | | | \$ | 62,858 |
| Industrial Fence | | | | \$ | 114,645 |
| Legacy Painting | | | | \$ | 780,486 |
| MW Powell | | | | \$ | 328,723 |
| Market Contracting | | | | \$ | 1,543 |
| Martinez Frog | | | | \$ | 30,290 |
| Mercommbe, Inc. | | | | \$ | 2,080 |
| MZI Building Services | | | | \$ | 67,735 |
| NES, Inc. | | | | \$ | 2,058,036 |
| Ornelas Construction Supply | | | | \$ | 2,112,470 |
| PanAmerican Construction | | | | \$ | 14,863 |
| Paniagua Group | | | | \$ | 158,854 |
| PCS Power & Communications Solutions | | | | \$ | 817,658 |
| Pinto Construction | | | | \$ | 595,025 |
| Quantum Crossing | | | | \$ | 2,307,359 |
| R & I Ornamental Iron | | | | \$ | 87,814 |
| Reyes Group | | | | \$ | 969,255 |
| Royal Crane Service | | | | \$ | 81,744 |
| RT Materials | | | | \$ | 3,640 |
| S & M Carpets | | | | \$ | 72,902 |
| Sanchez Paving | | | | \$ | 117,569 |
| Truck King Hauling | | | | \$ | 153,926 |
| Universal Insulation | | | | \$ | 4,912,749 |
| Universal Ironworks | | | | ***** | 20,166 |
| Vargas Mechanical | | | | \$ | 2,227,035 |
| Weld Tech | | | | \$ | 22,900 |
| SUBTOTAL | | \$ 58,883,786 | \$ 15,809,364 | <i>4</i> \$ | 57,752,224 |

2019 SUMMARY @ Jan 1 thru Sept 30, 2019

| PROJECT NAME/MBE SUB NAME | MBE % GOAL/ACTUAL % ACHIEVED/ CONTRACT AMOUNT | A | FRICAN AMERICAN AMOUNT | ASIAN | | HISPANIC |
|-----------------------------------|-----------------------------------------------|----|---------------------------|------------------|----|------------|
| SWEDISH COVENANT HOSPITAL | 24.0/31.3 | | | | _ | |
| | \$ 9,070,888 | | | | | |
| Escarpita Construction | | | | | \$ | 752,166 |
| Ornelas Construction Supply | | | | | \$ | 884,156 |
| Universal Insulation | | | | | \$ | 179,811 |
| Gim Electric | | | | \$ 569,825 | | |
| US Architectural Glass And Metal | | \$ | 177,325 | | | |
| Continental Painting & Decorating | | \$ | 99,888 | | | |
| Complete Mechanical Piping | | \$ | 176,437 | | | |
| SUBTOTAL | | \$ | <i>4</i> 53,650 | \$ 569,825 | \$ | 1,816,133 |
| MBE GRAND TOTAL | | \$ | 59,337,436 | \$ 16,379,189 | \$ | 59,568,357 |

| WBE ETHNICITY | | | | | | |
|-----------------------------------------------|-----------------------------------------------|------------------|---------------|-----------------|---------|--------------------|
| PROJECT NAME/WBE SUB NAME | WBE % GOAL/ACTUAL % ACHIEVED/ CONTRACT AMOUNT | AMERICAN OUNT | ASIAN | HISPANIC | WHIT | E/CAUCASIAN |
| RUSH UNIVERSITY MEDICAL CENTER | 4.0/4.9 | | | | | |
| | \$ 542,355,000 | | | | | |
| C& G Construction Supply | | \$ 336,678 | | | | |
| EE Bailey Bldg. Supply | | \$ 1,389,973 | | | | |
| E. King Construction | | \$ 758,259 | | | | |
| Garth Building Products | | \$ 698,200 | | | | |
| Jewel Construction | | \$ 2,011,029 | | | | |
| Unique Casework Installation | | \$ 258,247 | | | | |
| Coleman Fire Proof Door | | | \$ 119,649 | | | |
| Chicago Pipe and Boiler | | | | \$ 674,894 | | |
| Forming Concepts | | | | \$ 397,789 | | |
| Fullerton Industrial Supply | | | | \$ 797,658 | | |
| Lizzy Lift | | | | \$ 11,366 | | |
| Luisa De Roo Architecture | | | | \$ 658,832 | | |
| Mecommbe, Inc. | | | | \$ 1,040,679 | | |
| Advanced Supply | | | | | \$ | 6,698 |
| Ambar, Inc. | | | | | \$ | 5,224 |
| Andersen Concrete Plumbing Argo Summit Supply | | | | | \$ | 300,862 901,061 |
| Beckit, Inc. | | | | | φ \$ | 1,561 |
| Bigane Paving, Inc. | | | | | \$ | 160,178 |
| Boswell Building Contractors | | | | | \$ | 1,444,684 |
| Bourbon Tile & Marble | | | | | \$ | 639,619 |
| Brennan Steel, Inc. Canino Electric | | | | | ф Ф | 246,167 467,463 |
| Central States Manfacturing & Sales | | | | | Ψ \$ | 349,485 |
| Crouch Seranko Masonry | | | | | *** | 1,566,071 |
| CT Mechanical | | | | | \$ | 1,089,237 |

| | GOAL/ACTUAL % ACHIEVED/ CONTRACT | AFRICAN AMERICAN | | | | |
|------------------------------------------------------|----------------------------------|------------------|-------|----------|----------------------------------|----------------|
| PROJECT NAME/WBE SUB NAME | AMOUNT | AMOUNT | ASIAN | HISPANIC | | E/CAUCASIAI |
| Davis Mechanical | | | | | \$ | 80,96 |
| Evergreen Supply Every Blooming Industrial Supply | | | | | \$ | 242,74 8,37 |
| General Ceilings of IL | | | | | Φ \$ | 50,12 |
| Great Lakes Metals Corp | | | | | \$ | 5,63 |
| Jade Carpentry | | | | | \$ | 714,59 |
| J-MAČ | | | | | \$ | 61 |
| JNS Trucking | | | | | \$ | 50,29 |
| KBI Custom Case | | | | | \$ | 65,87 |
| Kedmont Waterproofing | | | | | \$ | 426,85 |
| Lady Lift | | | | | \$ \$ \$ \$ \$ \$ \$ \$ \$ \$ \$ | 130,99 |
| LaGrange Crane Service Laural Supply | | | | | Φ 2 | 74,63 15,83 |
| Leyden Electric | | | | | \$ | 1,403,00 |
| Luisa Roo Architecture | | | | | \$ | 714,85 |
| Luise, Inc | | | | | \$ | 24,28 |
| MA Steel Erectors | | | | | \$ | 488,41 |
| Maywood Industries | | | | | \$ | 4,60 |
| Midco Electric | | | | | \$ | 819,62 |
| Occupational Training & Supply | | | | | \$ | 59,78 |
| Ogeden Avenue Materials | | | | | \$ | 56,80 |
| Oui Oui Enterprises | | | | | \$ | 87,14 |
| RHL Insulation | | | | | \$ | 105,26 |
| Reese Recreation Products | | | | | \$ | 43,35 |
| Roughneck Concrete Drilling | | | | | \$ | 206,52 |
| Shorestone Group | | | | | \$ | 25 |
| Stevenson Crane | | | | | \$ | 841,89 |
| TAC Construction | | | | | \$ | 42,13 |

| PROJECT NAME/WBE SUB NAME | WBE % GOAL/ACTUAL % ACHIEVED/ CONTRACT AMOUNT | RICAN AMERICAN AMOUNT | ASIAN | | HISPANIC | WHI. | TE/CAUCASIAN |
|---------------------------------------------------------------|-----------------------------------------------|--------------------------|---------------|----------|------------------|----------------|------------------------------|
| Teleplus, Inc. | | 7 | | | | \$ | 535,197 |
| Window Treatments | | | | | | \$ | 6,250 |
| Wolf Electric Supply | | | | | | \$ | 3,163,317 |
| SUBTOTAL | | \$ 5,452,386 | \$ 119,649 | \$ | 3,581,218 | \$ | 17,648,552 |
| SWEDISH COVENANT HOSPITAL | 4.0/9.0 \$ 9,070,888 | | | | | | |
| Evergreen Supply Crouch -Seranko Masonry Terry Plumbing | | | | | 40.040 | \$ \$ \$ | 65,194 114,021 554,313 |
| Mercommbe, Inc. Argo Supply | | | | \$ \$ | 13,616 69,124 | | |
| SUBTOTAL | | \$ | \$ | \$ | 82,740 | \$ | 733,528 |
| WBE GRAND TOTAL | | \$ 5,452,386 | \$ 119,649 | \$ | 3,663,958 | \$ | 18,382,080 |

2019 SUMMARY @ Jan 1 thru Sept 30, 2019

| MBE ETHNICITY | | | | | | |
|----------------------------------------------------|----|----------------------------------------------|-------------------------------------------|----------------------------|-------|----------|
| PROJECT NAME/MBE SUB NAME | | MBE % DAL/ACTUAL % ACHIEVED/ CONTRACT AMOUNT | AF | RICAN AMERICAN AMOUNT | ASIAN | HISPANIC |
| RUSH UNIVERSITY MEDICAL CENTER | | 24.0/24.4 | | | | |
| NOSTI ONIVERSITI MEDICAE CENTER | \$ | 542,355,000 | | | | |
| 1 at Driggity Flavotor Co | Ą | 342,333,000 | φ | 2.002.054.00 | | |
| 1st Priority Elevator Co. A&L Products&Services | | | \$ | 2,982,951.80 268,123.72 | | |
| | | | \$ | 16,702.52 | | |
| Abby Supply | | | φ | 507,595.00 | | |
| Able Fuel Oil, Inc, Agee International | | | φ | 884,248.00 | | |
| Agee international Ashlaur Construction | | | Φ | 7,514.78 | | |
| Bo-Berg Communications | | | Φ | 985,568.00 | | |
| <u> </u> | | | φ | 1,173,900.00 | | |
| Bonaparte Brown & Momen | | | φ | 6,006,435.32 | | |
| Continental Painting & Decorating | | | φ | 1,146,437 | | |
| Diamond Waste and Recycling | | | φ | 15,575 | | |
| Dynamic Wrecking & Excav. | | | \$ \$ \$ \$ \$ \$ \$ \$ \$ \$ \$ \$ \$ \$ | 33,947 | | |
| Evans Electric | | | \$ | 3,569,517 | | |
| Express Electric | | | \$ | 10,040,778 | | |
| Foster Electric | | | \$ | 2,354,354 | | |
| Garth Building Products | | | Ψ | 1931709.32 | | |
| Glass Designers, Inc. | | | | 89242 | | |
| II in One Contractors, Inc. | | | \$ | 4,457,686 | | |
| JSR Enterprises | | | \$ \$ \$ | 2,978,854 | | |
| Jewel Construction | | | \$ | 9,296 | | |
| Leeway Contractors, Inc. | | | • | 55142.67 | | |
| MSM Solutions | | | \$ | 742,396 | | |
| Namat Construction | | | \$ | 182,884.55 | | |
| Oakley Construction | | | \$ | 9,615,949 | | |
| Profasts | | | \$ | 251,241 | | |
| Professional Elevator Services | | | \$ | 42,244 | | |
| Ross Mechanical | | | \$ | 250,837.00 | | |
| Sandsmith Construction | | | \$ \$ \$ \$ \$ \$ | 3,532 | | |
| Terrell Materials | | | \$ | 1,224,591 | | |

2019 SUMMARY @ Jan 1 thru Sept 30, 2019

| MBE ETHNICITY | | | | | | | |
|---------------------------------|-----------------------------------------------|----------------|---------------------------|-------------------------------|-----------|-----|-----------|
| PROJECT NAME/MBE SUB NAME | MBE % GOAL/ACTUAL % ACHIEVED/ CONTRACT AMOUNT | AF | FRICAN AMERICAN AMOUNT | | ASIAN | | HISPANIC |
| Tri-Star Supply, Inc. | | \$ | 5,464,727 | | | | |
| US Architectural Glass & Metal | | \$ | 733,350 | | | | |
| Unique Casework Installation | | \$ \$ \$ | 98,190 | | | | |
| Virmac Services, Inc. | | \$ | 758,266 | | | | |
| Ampere Electric | | | | \$ | 5,402,384 | | |
| Black Dog Petroleum | | | | \$ | 37,832 | | |
| Chakra, Inc | | | | \$ \$ \$ \$ \$ \$ \$ \$ \$ \$ | 928,593 | | |
| Sachi, Inc. | | | | \$ | 1,547,572 | | |
| Electro Kinectics | | | | \$ | 110,482 | | |
| Nak-Man Corporation | | | | \$ | 3,125,800 | | |
| Pace Systems | | | | \$ | 2,154,476 | | |
| Martinez Pre-Cast | | | | \$ | 2,372,009 | | |
| Ram Fire Protection | | | | \$ | 123,354 | | |
| Strut & Fastner Supply | | | | \$ | 6,863 | | |
| ACCH, Inc. | | | | | | \$ | 239,945 |
| Alliance Companies | | | | | | \$ | 7,351,745 |
| Araiza Corporation | | | | | | \$ | 420,676 |
| Achitectural Systems, Inc. | | | | | | \$ | 129,672 |
| ASC Insulation & Fireproofing | | | | | | \$ | 1,231,360 |
| Chicago Construction | | | | | | \$ | 47,576 |
| Chicago United Industries | | | | | | \$ | 522,504 |
| City Lights | | | | | | \$ | 255,738 |
| Corsico Construction | | | | | | \$ | 218,855 |
| Cutting Edge Electric | | | | | | \$ | 652,534 |
| Dekayo Corporation | | | | | | \$ | 1,195 |
| Delgado Erectors | | | | | | \$ | 7,744,213 |
| Diversified General Contractors | | | | | | \$ | 6,790,901 |
| DTI of Illinois | | | | | | \$ | 332,346 |
| Durango Painting | | | | | | *** | 271,207 |
| Elston Matetials | | | | | | \$ | 131,702 |
| Escarpita Construction | | | | | | \$ | 3,046,797 |

2019 SUMMARY @ Jan 1 thru Sept 30, 2019

| MBE ETHNICITY | | | | | |
|--------------------------------------|----------------------------------------|------------------|---------------|------|------------|
| | MBE % GOAL/ACTUAL % ACHIEVED/ CONTRACT | AFRICAN AMERICAN | | | |
| PROJECT NAME/MBE SUB NAME | AMOUNT | AMOUNT | ASIAN | | HISPANIC |
| Fulletron Industrial Supply | | | | \$ | 2,799,172 |
| GG Connections | | | | \$ | 1,161 |
| Galaxy | | | | | 17,020 |
| Garco Enterprises | | | | \$ | 7,423,579 |
| H & P Contractor, Inc. | | | | \$ | 62,858 |
| Industrial Fence | | | | \$ | 114,645 |
| Legacy Painting | | | | \$ | 780,486 |
| MW Powell | | | | \$ | 328,723 |
| Market Contracting | | | | \$ | 1,543 |
| Martinez Frog | | | | \$ | 30,290 |
| Mercommbe, Inc. | | | | \$ | 2,080 |
| MZI Building Services | | | | \$ | 67,735 |
| NES, Inc. | | | | \$ | 2,058,036 |
| Ornelas Construction Supply | | | | \$ | 2,112,470 |
| PanAmerican Construction | | | | \$ | 14,863 |
| Paniagua Group | | | | \$ | 158,854 |
| PCS Power & Communications Solutions | | | | \$ | 817,658 |
| Pinto Construction | | | | \$ | 595,025 |
| Quantum Crossing | | | | \$ | 2,307,359 |
| R & I Ornamental Iron | | | | \$ | 87,814 |
| Reyes Group | | | | \$ | 969,255 |
| Royal Crane Service | | | | \$ | 81,744 |
| RT Materials | | | | \$ | 3,640 |
| S & M Carpets | | | | \$ | 72,902 |
| Sanchez Paving | | | | \$ | 117,569 |
| Truck King Hauling | | | | \$ | 153,926 |
| Universal Insulation | | | | **** | 4,912,749 |
| Universal Ironworks | | | | \$ | 20,166 |
| Vargas Mechanical | | | | \$ | 2,227,035 |
| Weld Tech | | | | \$ | 22,900 |
| SUBTOTAL | | \$ 58,883,786 | \$ 15,809,364 | ! \$ | 57,752,224 |

2019 SUMMARY @ Jan 1 thru Sept 30, 2019

| PROJECT NAME/MBE SUB NAME | MBE % GOAL/ACTUAL % ACHIEVED/ CONTRACT AMOUNT | A | FRICAN AMERICAN AMOUNT | ASIAN | | HISPANIC |
|-----------------------------------|-----------------------------------------------|----|---------------------------|------------------|----|------------|
| SWEDISH COVENANT HOSPITAL | 24.0/31.3 | | | | _ | |
| | \$ 9,070,888 | | | | | |
| Escarpita Construction | | | | | \$ | 752,166 |
| Ornelas Construction Supply | | | | | \$ | 884,156 |
| Universal Insulation | | | | | \$ | 179,811 |
| Gim Electric | | | | \$ 569,825 | | |
| US Architectural Glass And Metal | | \$ | 177,325 | | | |
| Continental Painting & Decorating | | \$ | 99,888 | | | |
| Complete Mechanical Piping | | \$ | 176,437 | | | |
| SUBTOTAL | | \$ | <i>4</i> 53,650 | \$ 569,825 | \$ | 1,816,133 |
| MBE GRAND TOTAL | | \$ | 59,337,436 | \$ 16,379,189 | \$ | 59,568,357 |

| WBE ETHNICITY | | | | | | |
|-----------------------------------------------|-----------------------------------------------|------------------|---------------|-----------------|---------|--------------------|
| PROJECT NAME/WBE SUB NAME | WBE % GOAL/ACTUAL % ACHIEVED/ CONTRACT AMOUNT | AMERICAN OUNT | ASIAN | HISPANIC | WHIT | E/CAUCASIAN |
| RUSH UNIVERSITY MEDICAL CENTER | 4.0/4.9 | | | | | |
| | \$ 542,355,000 | | | | | |
| C& G Construction Supply | | \$ 336,678 | | | | |
| EE Bailey Bldg. Supply | | \$ 1,389,973 | | | | |
| E. King Construction | | \$ 758,259 | | | | |
| Garth Building Products | | \$ 698,200 | | | | |
| Jewel Construction | | \$ 2,011,029 | | | | |
| Unique Casework Installation | | \$ 258,247 | | | | |
| Coleman Fire Proof Door | | | \$ 119,649 | | | |
| Chicago Pipe and Boiler | | | | \$ 674,894 | | |
| Forming Concepts | | | | \$ 397,789 | | |
| Fullerton Industrial Supply | | | | \$ 797,658 | | |
| Lizzy Lift | | | | \$ 11,366 | | |
| Luisa De Roo Architecture | | | | \$ 658,832 | | |
| Mecommbe, Inc. | | | | \$ 1,040,679 | | |
| Advanced Supply | | | | | \$ | 6,698 |
| Ambar, Inc. | | | | | \$ | 5,224 |
| Andersen Concrete Plumbing Argo Summit Supply | | | | | \$ | 300,862 901,061 |
| Beckit, Inc. | | | | | φ \$ | 1,561 |
| Bigane Paving, Inc. | | | | | \$ | 160,178 |
| Boswell Building Contractors | | | | | \$ | 1,444,684 |
| Bourbon Tile & Marble | | | | | \$ | 639,619 |
| Brennan Steel, Inc. Canino Electric | | | | | ф Ф | 246,167 467,463 |
| Central States Manfacturing & Sales | | | | | Ψ \$ | 349,485 |
| Crouch Seranko Masonry | | | | | *** | 1,566,071 |
| CT Mechanical | | | | | \$ | 1,089,237 |

| | GOAL/ACTUAL % ACHIEVED/ CONTRACT | AFRICAN AMERICAN | | | | |
|------------------------------------------------------|----------------------------------|------------------|-------|----------|----------------------------------|----------------|
| PROJECT NAME/WBE SUB NAME | AMOUNT | AMOUNT | ASIAN | HISPANIC | | E/CAUCASIAI |
| Davis Mechanical | | | | | \$ | 80,96 |
| Evergreen Supply Every Blooming Industrial Supply | | | | | \$ | 242,74 8,37 |
| General Ceilings of IL | | | | | Φ \$ | 50,12 |
| Great Lakes Metals Corp | | | | | \$ | 5,63 |
| Jade Carpentry | | | | | \$ | 714,59 |
| J-MAČ | | | | | \$ | 61 |
| JNS Trucking | | | | | \$ | 50,29 |
| KBI Custom Case | | | | | \$ | 65,87 |
| Kedmont Waterproofing | | | | | \$ | 426,85 |
| Lady Lift | | | | | \$ \$ \$ \$ \$ \$ \$ \$ \$ \$ \$ | 130,99 |
| LaGrange Crane Service Laural Supply | | | | | Φ 2 | 74,63 15,83 |
| Leyden Electric | | | | | \$ | 1,403,00 |
| Luisa Roo Architecture | | | | | \$ | 714,85 |
| Luise, Inc | | | | | \$ | 24,28 |
| MA Steel Erectors | | | | | \$ | 488,41 |
| Maywood Industries | | | | | \$ | 4,60 |
| Midco Electric | | | | | \$ | 819,62 |
| Occupational Training & Supply | | | | | \$ | 59,78 |
| Ogeden Avenue Materials | | | | | \$ | 56,80 |
| Oui Oui Enterprises | | | | | \$ | 87,14 |
| RHL Insulation | | | | | \$ | 105,26 |
| Reese Recreation Products | | | | | \$ | 43,35 |
| Roughneck Concrete Drilling | | | | | \$ | 206,52 |
| Shorestone Group | | | | | \$ | 25 |
| Stevenson Crane | | | | | \$ | 841,89 |
| TAC Construction | | | | | \$ | 42,13 |

| PROJECT NAME/WBE SUB NAME | WBE % GOAL/ACTUAL % ACHIEVED/ CONTRACT AMOUNT | RICAN AMERICAN AMOUNT | ASIAN | | HISPANIC | WHI. | TE/CAUCASIAN |
|---------------------------------------------------------------|-----------------------------------------------|--------------------------|---------------|----------|------------------|----------------|------------------------------|
| Teleplus, Inc. | | 7 | | | | \$ | 535,197 |
| Window Treatments | | | | | | \$ | 6,250 |
| Wolf Electric Supply | | | | | | \$ | 3,163,317 |
| SUBTOTAL | | \$ 5,452,386 | \$ 119,649 | \$ | 3,581,218 | \$ | 17,648,552 |
| SWEDISH COVENANT HOSPITAL | 4.0/9.0 \$ 9,070,888 | | | | | | |
| Evergreen Supply Crouch -Seranko Masonry Terry Plumbing | | | | | 40.040 | \$ \$ \$ | 65,194 114,021 554,313 |
| Mercommbe, Inc. Argo Supply | | | | \$ \$ | 13,616 69,124 | | |
| SUBTOTAL | | \$ | \$ | \$ | 82,740 | \$ | 733,528 |
| WBE GRAND TOTAL | | \$ 5,452,386 | \$ 119,649 | \$ | 3,663,958 | \$ | 18,382,080 |



MEMORANDUM

To: The Honorable Pat Dowell

Chairman, Committee on the Budget and Government Operations

From: Maurice D. Cox

Commissioner

Department of Planning and Development

CC: Tiffany Sostrin

Mayor's Office of Intergovernmental Affairs

Date: November 12, 2019

Re: Request for Information from Annual Appropriation Committee Hearing

ID#: 54-04 Increases

The attached information is in response to questions posed at our department's hearing on November 7, 2019 to discuss the proposed 2020 budget.

Alderman Riley asked for a list of non-union employee salary increases.

DPD has 33 non-union staff in graded titles who are scheduled for a salary increases in 2020.

DPD has zero non-union special rate staff who will receive an unscheduled salary increase in 2020.



MEMORANDUM

To: The Honorable Pat Dowell

Chairman, Committee on the Budget and Government Operations

From: Maurice D. Cox

Commissioner

Department of Planning and Development

CC: Tiffany Sostrin

Mayor's Office of Intergovernmental Affairs

Date: November 12, 2019

Re: Request for Information from Annual Appropriation Committee Hearing

ID#: 54-05 Services

The attached information is in response to questions posed at our department's hearing on November 7, 2019 to discuss the proposed 2020 budget.

Alderman Riley asked for a list of outsourced services for 2020.

DPD does not plan to outsource any services in 2020.



MEMORANDUM

To: The Honorable Pat Dowell

Chairman, Committee on the Budget and Government Operations

From: Maurice D. Cox

Commissioner

Department of Planning and Development

CC: Tiffany Sostrin

Mayor's Office of Intergovernmental Affairs

Date: November 12, 2019

Re: Request for Information from Annual Appropriation Committee Hearing

ID#: 54-06 Budget

The attached information is in response to questions posed at our department's hearing on November 7, 2019 to discuss the proposed 2020 budget.

Alderman Tunney asked for information on where positions on page 163 – Econ Dev, PD, HP budgeted positions are now budgeted.

The budget details for the affected positions are attached.

2020 Budget Hearing Follow up

ID # 54-06 (Positions) - Alderman Tunney Question

| Page # | Section | Position Title | Status | Fund | Page # | Section |
|--------|-----------------------------|---------------------------------|----------------------------------------------------------------------------------------------------------------------------------------------------------------------------------------------------------------------------------------------------------------------------------------------------------------------------------------|------|--------|---------------------------------|
| 163 | 4026 - Business Development | Deputy Commissioner | Moved to TIF Admin/aligning with work responsibilities for the new Invest South/West etc. | 0B21 | 523 | 4039 - Neighborhood Opportunity |
| 163 | 4026 - Business Development | Project Coordinator | Coverted to Coordinator of Econ Dev I (same section) | | | |
| 163 | 4026 - Business Development | Coordinating Planner | Moved to TIF Admin/aligning with work responsibilities based on cost allocation analysis | 0B21 | 522 | 4017 - TIF Underwriting |
| 163 | 4026 - Business Development | Exec Admin Assistant I | Moved to TIF Admin/aligning with work responsibilities for the new Invest South/West etc. | 0B21 | 523 | 4026 - Business Development |
| 163 | 4026 - Business Development | Assistant Commissioner | Moved to TIF Admin/aligning with work responsibilities for the new Invest South/West etc. | 0B21 | 523 | 4026 - Business Development |
| | | | | | | |
| 164 | 4028 - Planned Development | Coordinating Planner | Moved to NOF/aligning with work responsibilities for the new Invest South/West etc. | 0B41 | 537 | 4028 - Planned Development |
| 164 | 4028 - Planned Development | Coordinator of Special Projects | Reclassified to a Project Coordinator and moved to Section 4029-Zoning Ordinance | 100 | 164 | 4029-Zoning Ordinance |
| 164 | 4029-Zoning Ordinance | City Planner V | Formerly City Planner III | | | |
| 164 | 4029-Zoning Ordinance | Zoning Plan Examiner | Step Increases (same title) | | | |
| 164 | 4029-Zoning Ordinance | Executive Secretary II | Eliminated due to vacancy reduction | | | |
| 164 | 4029-Zoning Ordinance | Staff Assistant | Moved to Section 4036 - Planning and Design | 100 | 165 | 4036-Planning and Design |
| | | | | | | |
| 165 | 4036-Planning and Design | Coordinating Planner | Added from TIF Admin | 0B21 | 523 | 4036-Planning and Design |
| 165 | 4036-Planning and Design | City Planner V | New Position for Community Engagement/Invest South/West | | | |
| 165 | 4036-Planning and Design | Executive Secretary I | Eliminated due to vacancy reduction | | | |
| 165 | 4036-Planning and Design | Staff Assistant | Moved from Section 4029 - Zoning Ordiance | | | |
| | | | | | | |
| 165 | 4036-Historic Preservation | City Planner III | Coverted to City Planner V and moved to Zoning Administration; | | | |
| 165 | 4036-Historic Preservation | | This section did not lose a position. Due to an oversight, we forgot to move a position in the budget system; however, a position of a Coordinating Planner (Daniel Klaiber) was moved from the Planned Development section to Historic Preservation section. As a result, the HP section position count remains the same: 7 positions | | | |

2020 Budget Hearing Follow up

ID # 54-06 (Positions) - Alderman Tunney Question

| Page # | Section | Position Title | Status | Fund | Page # | Section |
|--------|-----------------------------|---------------------------------|----------------------------------------------------------------------------------------------------------------------------------------------------------------------------------------------------------------------------------------------------------------------------------------------------------------------------------------|------|--------|---------------------------------|
| 163 | 4026 - Business Development | Deputy Commissioner | Moved to TIF Admin/aligning with work responsibilities for the new Invest South/West etc. | 0B21 | 523 | 4039 - Neighborhood Opportunity |
| 163 | 4026 - Business Development | Project Coordinator | Coverted to Coordinator of Econ Dev I (same section) | | | |
| 163 | 4026 - Business Development | Coordinating Planner | Moved to TIF Admin/aligning with work responsibilities based on cost allocation analysis | 0B21 | 522 | 4017 - TIF Underwriting |
| 163 | 4026 - Business Development | Exec Admin Assistant I | Moved to TIF Admin/aligning with work responsibilities for the new Invest South/West etc. | 0B21 | 523 | 4026 - Business Development |
| 163 | 4026 - Business Development | Assistant Commissioner | Moved to TIF Admin/aligning with work responsibilities for the new Invest South/West etc. | 0B21 | 523 | 4026 - Business Development |
| | | | | | | |
| 164 | 4028 - Planned Development | Coordinating Planner | Moved to NOF/aligning with work responsibilities for the new Invest South/West etc. | 0B41 | 537 | 4028 - Planned Development |
| 164 | 4028 - Planned Development | Coordinator of Special Projects | Reclassified to a Project Coordinator and moved to Section 4029-Zoning Ordinance | 100 | 164 | 4029-Zoning Ordinance |
| 164 | 4029-Zoning Ordinance | City Planner V | Formerly City Planner III | | | |
| 164 | 4029-Zoning Ordinance | Zoning Plan Examiner | Step Increases (same title) | | | |
| 164 | 4029-Zoning Ordinance | Executive Secretary II | Eliminated due to vacancy reduction | | | |
| 164 | 4029-Zoning Ordinance | Staff Assistant | Moved to Section 4036 - Planning and Design | 100 | 165 | 4036-Planning and Design |
| | | | | | | |
| 165 | 4036-Planning and Design | Coordinating Planner | Added from TIF Admin | 0B21 | 523 | 4036-Planning and Design |
| 165 | 4036-Planning and Design | City Planner V | New Position for Community Engagement/Invest South/West | | | |
| 165 | 4036-Planning and Design | Executive Secretary I | Eliminated due to vacancy reduction | | | |
| 165 | 4036-Planning and Design | Staff Assistant | Moved from Section 4029 - Zoning Ordiance | | | |
| | | | | | | |
| 165 | 4036-Historic Preservation | City Planner III | Coverted to City Planner V and moved to Zoning Administration; | | | |
| 165 | 4036-Historic Preservation | | This section did not lose a position. Due to an oversight, we forgot to move a position in the budget system; however, a position of a Coordinating Planner (Daniel Klaiber) was moved from the Planned Development section to Historic Preservation section. As a result, the HP section position count remains the same: 7 positions | | | |



MEMORANDUM

To: The Honorable Pat Dowell

Chairman, Committee on the Budget and Government Operations

From: Maurice D. Cox

Commissioner

Department of Planning and Development

CC: Tiffany Sostrin

Mayor's Office of Intergovernmental Affairs

Date: November 12, 2019

Re: Request for Information from Annual Appropriation Committee Hearing

ID#: 54-07 TIF

The attached information is in response to questions posed at our department's hearing on November 7, 2019 to discuss the proposed 2020 budget.

Alderman Rodriguez asked for a list of TIF Works projects.

Please see the attached list of active TIF Works projects that are at various stages of completion, some of which will carry over into 2020. We anticipate approximately 20 new TIF Works projects that are at present unidentified to be added to the list in the coming year.

| TIFWORKS 2020: Projects/Projections | | | | |
|-------------------------------------|----------------------------------------------------------------|----------------------------------------|--|--|
| No. Applicant | | Company | | |
| | 2018 Active Projects (Carry over to 2019-2020) | | | |
| 1 | | Primrose Candy | | |
| 2 | | UCAN | | |
| 3 | St Augustine College / IWE | Vietnamese Association of Illinois | | |
| 4 | (Multiple Application) | Youth Outreach Servieces | | |
| 5 | | Centro Romero | | |
| 6 | | LUCHA | | |
| 7 | Evanston Technology Partners | Evanston Technology Partners | | |
| | BSD Industries | BSD Industries | | |
| 9 | Mintex, Inc. | Mintex, Inc. | | |
| | 2019 Projects (Carry o | over to 2020) | | |
| 1 | 50/50 Program - Industrial Council of | Ayalytical Instrument (#3) | | |
| <u> </u> | Nearwest Chicago | | | |
| 2 | 50/50 Program - Industrial Council of Nearwest Chicago | Great Central Brewing Company | | |
| | 50/50 Program - Industrial Council of | | | |
| 3 | Nearwest Chicago | O'Brien | | |
| 4 | i vear west efficage | Lawrence Hall | | |
| 5 | | Healthcare Alternatives | | |
| 6 | St Augustine College / IWE | ASI Inc. | | |
| 7 | (Multiple Application) | Haymarket Center | | |
| 8 | | A Safe Haven | | |
| | City Grange, LLC. (United We Blossom) | City Grange, LLC. (United We Blossom) | | |
| | | PTSA Commercial Support - | | |
| 10 | Baron Waller / Culver's | Culver's | | |
| | | PTSA Commercial Support - | | |
| 11 | Rome Cliff / Peach's | Peaches | | |
| 12 | 50/50 Program - Industrial Council of | Service One | | |
| | Nearwest Chicago | Matropolis Coffee | | |
| 13 | 50/50 Program - North Branch Works | Metropolis Coffee | | |
| 14 | 50/50 Program - Peterson Pulaski Business & Industrial Council | Midco | | |
| 15 | SMH2 Manufacturing dba Blueprint Foods | SMH2 Manufacturing dba Blueprint Foods | | |
| 16 | Ease the Day | Buzzer Real Estate | | |
| 17 | (Multiple Application) | South-East Asia Center | | |
| 18 | 50/50 Program - Greater Southwest Development Corporation | Circle Creations dba Lion Circle | | |
| 19 | Inspiration Corporation | Inspiration Corporation | | |

| No. | Applicant | Company |
|-----|-----------------------------------------------------------|-------------------------------------------------|
| 20 | | Taylor Farms Illinois, Inc. |
| 21 | | Habilitative Systems, Inc. |
| 22 | St Augustine College / IWE (Multiple Application) | Mile Square Health Center |
| 23 | | Metropolitan Family Services |
| 24 | | Mujeres Latinas en Accion |
| 25 | 50/50 Program - Industrial Council of Nearwest Chicago | Graymont Medical |
| 26 | 50/50 Program - Industrial Council of Nearwest Chicago | Meloria K. LLC |
| 27 | 50/50 Program - Industrial Council of Nearwest Chicago | Reliable Plating |
| | 2020 Projected New | |
| - | Bens BBQ | Mama Creole |
| 2 | Mintex, Inc. (2nd Application) | Mintex, Inc. |
| | A Better Tomorrow (ABT) Youth Employment | A Better Tomorrow (ABT) Youth Employment |
| 3 | Facility (Hair braiding) | Facility (Hair braiding) |
| 4 | 50/50 Program - Calumet Area Industrial Commission | Gotham Greens |
| 5 | NEIU (Multiple Application) | NEIU Small Businesses Training |
| | Redline Modernization Support | Redline Modernization Support (Estimate |
| 6 | (Multiple Application) Joe Santillo (Injury Prevention) | about 10 Businesses) |
| 7 | (Multiple Application) | Multiple Applicatin TBD |
| , | Edgewater Chamber of Commerce/ Caitlin | |
| | Bosios & Sean Connolly | 48th Ward Multiple Application (Est. 5) / Helix |
| 8 | (Multiple Application) | Café |
| | Freedman Seating | Freedman Seating |
| 10 | Haute Brats | Haute Brats |
| 11 | Peach's | Peach's (47th) |
| 12 | Chicago Metal Supply and Fabrication | Chicago Metal Supply and Fabrication |
| 13 | Busy Beaver Button Company | Busy Beaver Button Company |
| | Chicago Ornamental Iron, Inc. | Chicago Ornamental Iron, Inc. |
| | BSD Industries (2nd Application) | BSD Industries |
| 16 | Chicago Metal Rolled | Chicago Metal Rolled |

| No. | Applicant | Company |
|-------|-------------------------------------|-----------------------------------------------|
| 17 | Delux Sticher | Deluxe Sticher |
| 18 | Sipy Metals | Sipy Metals |
| 19 | Aztec Plastic | Aztec Plastic |
| 20 | CALCO Pallets | CALCO Pallets |
| | St. Augustine College/IWE (Multiple | 20 Small Businesses in 3 TIFs (Small Business |
| 21-40 | Applications) | Management Program) |
| 41 | Color Communications | Color Communications |
| 42 | Curl Mix | Curl Mix |
| 43 | Margie's Brand | Margie's Brand |

⁻Based on past experience from previous years, we are expecting a minimum of an additional 20 NEW TIFWorks projects for 2020 (these are not already listed).

⁻Currently working on renewing LIRI- TIFWorks 50/50 contracts for 19 TIF districts, which will be attached to approximately 15-20 new 50/50 projects in 2020.

| TIFWORKS 2020: Projects/Projections | | | | |
|-------------------------------------|----------------------------------------------------------------|----------------------------------------|--|--|
| No. Applicant | | Company | | |
| | 2018 Active Projects (Carry over to 2019-2020) | | | |
| 1 | | Primrose Candy | | |
| 2 | | UCAN | | |
| 3 | St Augustine College / IWE | Vietnamese Association of Illinois | | |
| 4 | (Multiple Application) | Youth Outreach Servieces | | |
| 5 | | Centro Romero | | |
| 6 | | LUCHA | | |
| 7 | Evanston Technology Partners | Evanston Technology Partners | | |
| | BSD Industries | BSD Industries | | |
| 9 | Mintex, Inc. | Mintex, Inc. | | |
| | 2019 Projects (Carry o | over to 2020) | | |
| 1 | 50/50 Program - Industrial Council of | Ayalytical Instrument (#3) | | |
| <u> </u> | Nearwest Chicago | | | |
| 2 | 50/50 Program - Industrial Council of Nearwest Chicago | Great Central Brewing Company | | |
| | 50/50 Program - Industrial Council of | | | |
| 3 | Nearwest Chicago | O'Brien | | |
| 4 | i vear west efficage | Lawrence Hall | | |
| 5 | | Healthcare Alternatives | | |
| 6 | St Augustine College / IWE | ASI Inc. | | |
| 7 | (Multiple Application) | Haymarket Center | | |
| 8 | | A Safe Haven | | |
| | City Grange, LLC. (United We Blossom) | City Grange, LLC. (United We Blossom) | | |
| | | PTSA Commercial Support - | | |
| 10 | Baron Waller / Culver's | Culver's | | |
| | | PTSA Commercial Support - | | |
| 11 | Rome Cliff / Peach's | Peaches | | |
| 12 | 50/50 Program - Industrial Council of | Service One | | |
| | Nearwest Chicago | Matropolis Coffee | | |
| 13 | 50/50 Program - North Branch Works | Metropolis Coffee | | |
| 14 | 50/50 Program - Peterson Pulaski Business & Industrial Council | Midco | | |
| 15 | SMH2 Manufacturing dba Blueprint Foods | SMH2 Manufacturing dba Blueprint Foods | | |
| 16 | Ease the Day | Buzzer Real Estate | | |
| 17 | (Multiple Application) | South-East Asia Center | | |
| 18 | 50/50 Program - Greater Southwest Development Corporation | Circle Creations dba Lion Circle | | |
| 19 | Inspiration Corporation | Inspiration Corporation | | |

| No. | Applicant | Company |
|-----|-----------------------------------------------------------|-------------------------------------------------|
| 20 | | Taylor Farms Illinois, Inc. |
| 21 | | Habilitative Systems, Inc. |
| 22 | St Augustine College / IWE (Multiple Application) | Mile Square Health Center |
| 23 | | Metropolitan Family Services |
| 24 | | Mujeres Latinas en Accion |
| 25 | 50/50 Program - Industrial Council of Nearwest Chicago | Graymont Medical |
| 26 | 50/50 Program - Industrial Council of Nearwest Chicago | Meloria K. LLC |
| 27 | 50/50 Program - Industrial Council of Nearwest Chicago | Reliable Plating |
| | 2020 Projected New | |
| - | Bens BBQ | Mama Creole |
| 2 | Mintex, Inc. (2nd Application) | Mintex, Inc. |
| | A Better Tomorrow (ABT) Youth Employment | A Better Tomorrow (ABT) Youth Employment |
| 3 | Facility (Hair braiding) | Facility (Hair braiding) |
| 4 | 50/50 Program - Calumet Area Industrial Commission | Gotham Greens |
| 5 | NEIU (Multiple Application) | NEIU Small Businesses Training |
| | Redline Modernization Support | Redline Modernization Support (Estimate |
| 6 | (Multiple Application) Joe Santillo (Injury Prevention) | about 10 Businesses) |
| 7 | (Multiple Application) | Multiple Applicatin TBD |
| , | Edgewater Chamber of Commerce/ Caitlin | |
| | Bosios & Sean Connolly | 48th Ward Multiple Application (Est. 5) / Helix |
| 8 | (Multiple Application) | Café |
| | Freedman Seating | Freedman Seating |
| 10 | Haute Brats | Haute Brats |
| 11 | Peach's | Peach's (47th) |
| 12 | Chicago Metal Supply and Fabrication | Chicago Metal Supply and Fabrication |
| 13 | Busy Beaver Button Company | Busy Beaver Button Company |
| | Chicago Ornamental Iron, Inc. | Chicago Ornamental Iron, Inc. |
| | BSD Industries (2nd Application) | BSD Industries |
| 16 | Chicago Metal Rolled | Chicago Metal Rolled |

| No. | Applicant | Company |
|-------|-------------------------------------|-----------------------------------------------|
| 17 | Delux Sticher | Deluxe Sticher |
| 18 | Sipy Metals | Sipy Metals |
| 19 | Aztec Plastic | Aztec Plastic |
| 20 | CALCO Pallets | CALCO Pallets |
| | St. Augustine College/IWE (Multiple | 20 Small Businesses in 3 TIFs (Small Business |
| 21-40 | Applications) | Management Program) |
| 41 | Color Communications | Color Communications |
| 42 | Curl Mix | Curl Mix |
| 43 | Margie's Brand | Margie's Brand |

⁻Based on past experience from previous years, we are expecting a minimum of an additional 20 NEW TIFWorks projects for 2020 (these are not already listed).

⁻Currently working on renewing LIRI- TIFWorks 50/50 contracts for 19 TIF districts, which will be attached to approximately 15-20 new 50/50 projects in 2020.



MEMORANDUM

To: The Honorable Pat Dowell

Chairman, Committee on the Budget and Government Operations

From: Maurice D. Cox

Commissioner

Department of Planning and Development

CC: Tiffany Sostrin

Mayor's Office of Intergovernmental Affairs

Date: November 12, 2019

Re: Request for Information from Annual Appropriation Committee Hearing

ID#: 54-08 Zoning

The attached information is in response to questions posed at our department's hearing on November 7, 2019 to discuss the proposed 2020 budget.

Alderman Ramirez-Rosa asked for a map of legally established units – Belmont/Kimball.

Due to the scope and research involved, DPD would like to better understand the request to provide helpful information to Alderman Ramirez-Rosa.

Please call me if you would like to discuss alternative means of researching and analyzing particular areas of your ward.



MEMORANDUM

To: The Honorable Pat Dowell

Chairman, Committee on the Budget and Government Operations

From: Maurice D. Cox

Commissioner

Department of Planning and Development

CC: Tiffany Sostrin

Mayor's Office of Intergovernmental Affairs

Date: November 12, 2019

Re: Request for Information from Annual Appropriation Committee Hearing

ID#: 54-09 TOD

The attached information is in response to questions posed at our department's hearing on November 7, 2019 to discuss the proposed 2020 budget.

Alderman La Spata asked for the number of affordable units created by TOD.

Through October 2019, 3,413 affordable units have been approved or created since January 2016 in projects that benefitted from TOD provisions in the City's zoning code.



MEMORANDUM

To: The Honorable Pat Dowell

Chairman, Committee on the Budget and Government Operations

From: Maurice D. Cox

Commissioner

Department of Planning and Development

CC: Tiffany Sostrin

Mayor's Office of Intergovernmental Affairs

Date: November 12, 2019

Re: Request for Information from Annual Appropriation Committee Hearing

ID#: 54-10 CSX

The attached information is in response to questions posed at our department's hearing on November 7, 2019 to discuss the proposed 2020 budget.

Alderman Coleman asked for a copy of the CSX Agreement and availability in the fund.

As requested, attached please find a copy of the CSX Agreement.

The current available balance in the CSX fund is \$ 1,854,787.75.

Exhibit A

NEIGHBORHOOD INVESTMENT FUNDS AGREEMENT

THIS AGREEMENT is made this 27th day of Jensel 1998, by and between CSX Intermodal, Inc. ("CSX"), a Delaware corporation, and the City of Chicago, an Illinois municipal corporation and home rule unit of local government (the "City") at Chicago, Illinois.

BACKGROUND ...

CSX desires to develop and construct a truck/train intermodal facility as further defined and depicted on Exhibit A, attached to and incorporated in this Agreement, ("Facility") to be located approximately between West Garfield Blvd. and 71st Street and Oakley Avenue and Hoyne Avenue. The proposed Facility, for which use CSX has requested a change in the City's zoning in the form of a Planned Development ("PD"), will occupy a large proportion of the City's existing 60th & Western Redevelopment Project area ("Redevelopment Project").

The City recognizes certain economic benefits may flow to the City once the Facility is operating, but CSX recognizes that the Facility, by its nature, may produce fewer tangible benefits, including job opportunities for residents of the surrounding area bounded generally by Racine Avenue, California Avenue, 55th Street and 64th Street (the "Impact Area") than envisioned by the City under other potential uses proposed for the Redevelopment Project. CSX and the City desire to promote the economic development of the Impact Area, and to that end, CSX is prepared to make certain payments ("Neighborhood Investment Funds") to promote and foster that economic development.

THEREFORE, CSX and the City agree as follows:

1. <u>Incorporation of Terms</u>. The foregoing Background information is incorporated by reference as if set forth fully here.

2. Payment of Neighborhood Investment Funds.

2.1 Upon the effective date of the PD and concurrently with the City's signing of this Agreement, CSX will tender into escrow ("Escrow") with a bank or other institution mutually acceptable to CSX and the Commissioner of Planning and Development ("Escrow Agent") the sum of \$1,000,000 ("Initial Payment"). Under an agreement with the Escrow Agent, the Escrow Agent will be empowered to act on the certifications and events specified in this paragraph. Following a ground breaking ceremony for the Facility held by CSX ("Ground Breaking") or on January 30, 1998, whichever occurs earlier, the City may direct the Escrow

Agent to release the Initial Payment to the City; if Ground Breaking occurs first, the City must certify to the Escrow Agent (with a copy to CSX) that Ground Breaking has occurred. The Initial Payment is to be applied by the City to foster economic development in the Impact Area. At any time prior to January 30, 1998, unless Ground Breaking has already occurred. CSX may direct the Escrow Agent to return the Initial Payment to CSX by submitting a certification to the Escrow Agent (with a copy to the City) stating that Ground Breaking has not occurred and that it is electing to terminate this Agreement with the City. If CSX makes an election to terminate this Agreement under this subparagraph 2.1, CSX will have no monetary obligation whatsoever to the City under this Agreement.

בשש יביפו דת כשא באבע ו

- 2.2 For 19 years beginning at the end of the first full calendar year after the date the PD is approved, CSX will annually tender to the City an amount equal to \$1.00 for each Truck (defined below) that enters and \$1.00 for each Truck that leaves the Facility during the calendar year just completed, or \$300,000, whichever amount is greater ("Annual Payment"). Each year after the year for which the 19th Annual Payment is required to be paid, CSX will tender the \$1.00-per-Truck Annual Payments referred to above without being subject to the \$300,000.00 minimum. CSX will make its Annual Payment no later than 30 days after the expiration of the calendar year for which payment is being made. CSX will include with its Annual Payments a statement of the number of Truck entries and exits for the calendar year being reported and paid.
- 2.3 For purposes of this Agreement, a *Truck* means a tractor and loaded revenue container or trailer combined; tandem or other multiple loaded revenue trailers or containers count as two or more Trucks, depending upon the multiple.
- Agreement be expended by the City to foster economic development in the Impact Area, as reasonably determined by the Commissioner of Planning and Development or the head of any successor department. The obligation for CSX to make the Annual Payments is intended to continue as long as this Agreement is in effect.
- 3. Adverse Changes in Real Property Tax Laws. If the applicable tax laws or methodology of applying them to the Facility as railroad property changes in a way that results in an increase in the real property taxes payable with respect to the Facility, payments by CSX under this Agreement will be reduced by an amount equal to the portion of any such increase accruing to the City during the corresponding applicable period of time. This provision, however, does not apply to any increases in the real property taxes payable as a consequence of any increases in the assessed valuation or tax rates, provided the tax laws and methodology of applying them to the Facility as railroad property has not changed.
- 4. CSX Right to Terminate. CSX may terminate this Agreement at any time. If CSX elects to terminate this Agreement after January 30, 1998 or Ground Breaking, whichever occurs earlier, pursuant to this paragraph 4, CSX shall pay the City \$150,000 ("Termination Payment") reflecting one-half the minimum Annual Payment. With the exception of any payments owed by CSX to the City pursuant to subparagraph 6.1, CSX will not be obligated to the pay the City any additional monies other than the Termination Payment.

5. Enforceability. If CSX, its affiliates, tenants, licensees, buyers, transferees, assignees, or successors in interest, or its or their contracted operators (all of the foregoing individually and collectively "Operator") files a suit seeking judicial invalidation of this Agreement or if this Agreement is judicially determined to be invalid, the filing of such suit or determination has the same effect as an election by an Operator to terminate this Agreement under paragraph 4.

Accrued Payments.

- 6.1 Except, as provided in paragraph 12 below, CSX remains responsible for all amounts, including those that may be found to be due pursuant to paragraph 8, accrued and unpaid under this Agreement before the date of any termination under paragraph 4 or this paragraph 6.
- 6.2 In the event of termination or expiry after January 30, 1998 or Ground Breaking, whichever occurs earlier, under paragraph 4 or 6, all payments which have accrued prior to such termination or expiry shall accelerate and become due and payable within 30 days. If the Operator does not make one or more payments contemplated under this Agreement within 30 business days following notice of arrearage by the City, the failure or refusal to do so will, unless disputed by the Operator, operates as an elective termination of the Agreement by CSX within the meaning of \$14\$, of the PD Plan of Development, which results in the expiration of the PD by its terms, without relieving the Operator of its obligation to make payments of amounts previously accrued. If the Operator and the City are in dispute regarding the amount of any Annual Payment, failure by the Operator to make such Annual Payment will not constitute an election to terminate this Agreement unless the Operator does not promptly remit any amounts adjudged by a court of competent jurisdiction or agreed to be owed to the City.
- 7. Records. CSX will maintain, or cause any other Operator to maintain, complete and adequate records of Truck entries and exits for the three-year calendar years most recently concluded so that the City can ascertain through Audit whether CSX has made the payments contemplated under this Agreement.

8. Audit.

8.1 Upon four (4) calendar days, written notice to CSX, the City has the right, limited except as provided otherwise below, to once in any calendar year to audit the books and records of the Operator, relating to the number of Trucks entering and leaving the Facility ("Audit") during the previous calendar year. If the City does not perform an Audit for a particular calendar year, the City's next Audit may, at the City's option, also include such previously unaudited calendar year. If the City does not perform an Audit for two consecutive calendar years, the City's next Audit may, at the City's option, also include the two previous calendar years not previously audited. Audits will be conducted between the hours of 8 a.m. and 5 p.m. central standard time unless otherwise mutually agreed by the Operator and the City. The City has the right to perform Audits with its own forces or by an outside auditor selected by the City. The City will pay all costs for any Audit, and if the Audit was performed by an outside auditor, CSX will reimburse the City for half the reasonable costs of the Audit within 30 calendar days following invoice from the City. If, however, any Audit discloses that the Operator has understated the combined number of Truck entries to and exits from the Facility in connection

7.03/37

with the payments required under subparagraph 2.2 above by 7% or more, CSX will reimburse the City for all the reasonable costs of the Audit within 30 calendar days following invoice from the City.

004 100 1000 MO 00001050

- 8.2 If the Operator misstates by 5% or more the combined number of truck entries to and exits from the Facility, or fails to maintain complete and adequate records for Audit purposes, as required in paragraph 7 (individually and collectively a "Record Error"), the City may, at its option, perform an Audit once every calendar quarter for the balance of the year following the date of the Audit disclosing the Record Error. If one or more Audits disclose that no Record Error has occurred for a full calendar year, the City is no longer permitted to perform quarterly Audits unless and until a later Audit reveals a new Record Error or unless the City can show evidence of Fraud. The City will bear the full cost of any Audit over one per calendar year unless (i) the Audit discloses that the Operator has misstated the combined number of Truck entries to and exits from the Facility in connection with the payments required under subparagraph 2.2 above by 7% or more, or unless (ii) the state of the Operator's records or lack of records make it unreasonably difficult through Audit to achieve a reasonably accurate determination of the amount of payments required. In either such case, CSX will bear the full cost of any Audit(s).
- 9. Entire Agreement. This Agreement constitutes the entire agreement and understanding between CSX and the City with respect to the matters addressed in it. This Agreement supersedes and replaces all prior written or oral proposals, and all negotiations and agreements, whether express or implied. This Agreement may only be modified or amended by a written document signed by properly authorized individuals on behalf of CSX and the City.
- 10. <u>Notices</u>. Any notice required to be made under this Agreement must be sent by first class mail with sufficient postage affixed, by courier, or delivered in person to the individuals identified below, as follows:

If to the City, at:

Department of Planning and Development

121 North LaSalle Street City Hall, Room 1101 Chicago, Illinois 60602 Attention: Commissioner

With copies to:

Department of Law 121 North LaSalle Street City Hall, Room 511 Chicago, Illinois 60602

Attention: Corporation Counsel

If to CSX, at:

CSX Intermodal, Inc. 7000 w. 71st Street

Bedford Park, Illinois 60638 Attention: Michael A. Dougherty CSX Intermodal, Inc. 301 W. Bay Street Jacksonville, Florida 32202-4434

Either party may modify its notice address by written notice to the other party.

- 11. Governing Law. This Agreement is governed as to performance and interpretation in accordance with the laws of the State of Illinois. Each party irrevocably submits itself to the original jurisdiction of those cours located within Cook County, Illinois, with regard to any of this Agreement. If any action is brought by either party against the other connerming this Agreement, it must do so only in those course located within Cook County, Illinois.
- 12. Successors and Assigns. This Agreement shall be binding on, and shall inure to the benefit of CSX and its successors and assigns. If CSX transfers its interests in the Facility, the transferce will assume the rights and obligations of CSX contained in this Agreement, and CSX will be reliaved of all such obligations as of the date of such transfer.

SIGNED by their duly summarized officers, all as of the date set forth above:

CSX INTERMODAL, INC.

Name: Lester M. Passa

ATTEST:

By: Jecuto

CITY OF CHICAGO

Name: Christopher P. 2513

Its: Commissioner

- DOCUMENT & CHOOM CHANGE OF STREET BY STATE IN THE STREET OF STREET

ORDINANCE

WHEREAS, about July 28, 1997 CSX Intermodal, Inc. (CSX) submitted to the City of Chicago an Application For An Amendment to the Zoning Ordinance. CSX seeks a Manufacturing Planned Development for the purpose of developing and building a truck/train intermodal facility (Facility) on property CSX controls lying generally within the City's 60th and Western Redevelopment Area (Redevelopment Area) established pursuant to the Tax Increment Allocation Redevelopment Act, 65 ILCS 5/11-74.4-1 et seq. (the Act); and

WHEREAS, while the Facility is expected to produce economic benefits for the City as a whole, by its nature it may produce fewer job opportunities or other tangible benefits in the Redevelopment Area and surrounding communities than contemplated in the City's redevelopment plan for the area; and

WHEREAS, in connection with its proposed Facility CSX proposes to furnish certain funds in the Redevelopment Area and surrounding communities, to be administered by the City, to foster further economic development around its proposed Facility in the area bounded by Racine and California Avenues, 55th and 64th Streets, and

WHEREAS, the City desires to accept these funds and to use them for that purpose in the area proposed, now therefore,

BE IT ORDAINED BY THE CITY COUNCIL OF THE CITY OF CHICAGO:

Section 1. The Commissioner of Planning is authorized to execute and the City Clerk to attest, subject to approval as to form and legality by the Corporation Counsel, a Neighborhood Investment Fund Agreement between the City of Chicago and CSX Intermodal, Inc. in substantially the form attached as Exhibit A.

FINANCE/CONTRACTS-DEPT PLANNING ;# 3/ 9

Any funds received pursuant to the Neighborhood Investment Fund Agreement are Section 2. to be placed into a Special Fund of the City of Chicago, budgeted and expended for purposes of cligible redevelopment project costs, as outlined in the Act, in the area bounded by Racine Avenue on the east, California Avenue on the west, 55th Street on the north, and 64th Street on the south.

This ordinance takes effect upon passage and approval. Section 3.

Exhibit A

NEIGHBORHOOD INVESTMENT FUNDS AGREEMENT

THIS AGREEMENT is made this 27th day of Jensel 1998, by and between CSX Intermodal, Inc. ("CSX"), a Delaware corporation, and the City of Chicago, an Illinois municipal corporation and home rule unit of local government (the "City") at Chicago, Illinois.

BACKGROUND ...

CSX desires to develop and construct a truck/train intermodal facility as further defined and depicted on Exhibit A, attached to and incorporated in this Agreement, ("Facility") to be located approximately between West Garfield Blvd. and 71st Street and Oakley Avenue and Hoyne Avenue. The proposed Facility, for which use CSX has requested a change in the City's zoning in the form of a Planned Development ("PD"), will occupy a large proportion of the City's existing 60th & Western Redevelopment Project area ("Redevelopment Project").

The City recognizes certain economic benefits may flow to the City once the Facility is operating, but CSX recognizes that the Facility, by its nature, may produce fewer tangible benefits, including job opportunities for residents of the surrounding area bounded generally by Racine Avenue, California Avenue, 55th Street and 64th Street (the "Impact Area") than envisioned by the City under other potential uses proposed for the Redevelopment Project. CSX and the City desire to promote the economic development of the Impact Area, and to that end, CSX is prepared to make certain payments ("Neighborhood Investment Funds") to promote and foster that economic development.

THEREFORE, CSX and the City agree as follows:

1. <u>Incorporation of Terms</u>. The foregoing Background information is incorporated by reference as if set forth fully here.

2. Payment of Neighborhood Investment Funds.

2.1 Upon the effective date of the PD and concurrently with the City's signing of this Agreement, CSX will tender into escrow ("Escrow") with a bank or other institution mutually acceptable to CSX and the Commissioner of Planning and Development ("Escrow Agent") the sum of \$1,000,000 ("Initial Payment"). Under an agreement with the Escrow Agent, the Escrow Agent will be empowered to act on the certifications and events specified in this paragraph. Following a ground breaking ceremony for the Facility held by CSX ("Ground Breaking") or on January 30, 1998, whichever occurs earlier, the City may direct the Escrow

Agent to release the Initial Payment to the City; if Ground Breaking occurs first, the City must certify to the Escrow Agent (with a copy to CSX) that Ground Breaking has occurred. The Initial Payment is to be applied by the City to foster economic development in the Impact Area. At any time prior to January 30, 1998, unless Ground Breaking has already occurred. CSX may direct the Escrow Agent to return the Initial Payment to CSX by submitting a certification to the Escrow Agent (with a copy to the City) stating that Ground Breaking has not occurred and that it is electing to terminate this Agreement with the City. If CSX makes an election to terminate this Agreement under this subparagraph 2.1, CSX will have no monetary obligation whatsoever to the City under this Agreement.

בשש יביפו דת כשא באבע ו

- 2.2 For 19 years beginning at the end of the first full calendar year after the date the PD is approved, CSX will annually tender to the City an amount equal to \$1.00 for each Truck (defined below) that enters and \$1.00 for each Truck that leaves the Facility during the calendar year just completed, or \$300,000, whichever amount is greater ("Annual Payment"). Each year after the year for which the 19th Annual Payment is required to be paid, CSX will tender the \$1.00-per-Truck Annual Payments referred to above without being subject to the \$300,000.00 minimum. CSX will make its Annual Payment no later than 30 days after the expiration of the calendar year for which payment is being made. CSX will include with its Annual Payments a statement of the number of Truck entries and exits for the calendar year being reported and paid.
- 2.3 For purposes of this Agreement, a *Truck* means a tractor and loaded revenue container or trailer combined; tandem or other multiple loaded revenue trailers or containers count as two or more Trucks, depending upon the multiple.
- Agreement be expended by the City to foster economic development in the Impact Area, as reasonably determined by the Commissioner of Planning and Development or the head of any successor department. The obligation for CSX to make the Annual Payments is intended to continue as long as this Agreement is in effect.
- 3. Adverse Changes in Real Property Tax Laws. If the applicable tax laws or methodology of applying them to the Facility as railroad property changes in a way that results in an increase in the real property taxes payable with respect to the Facility, payments by CSX under this Agreement will be reduced by an amount equal to the portion of any such increase accruing to the City during the corresponding applicable period of time. This provision, however, does not apply to any increases in the real property taxes payable as a consequence of any increases in the assessed valuation or tax rates, provided the tax laws and methodology of applying them to the Facility as railroad property has not changed.
- 4. CSX Right to Terminate. CSX may terminate this Agreement at any time. If CSX elects to terminate this Agreement after January 30, 1998 or Ground Breaking, whichever occurs earlier, pursuant to this paragraph 4, CSX shall pay the City \$150,000 ("Termination Payment") reflecting one-half the minimum Annual Payment. With the exception of any payments owed by CSX to the City pursuant to subparagraph 6.1, CSX will not be obligated to the pay the City any additional monies other than the Termination Payment.

5. Enforceability. If CSX, its affiliates, tenants, licensees, buyers, transferees, assignees, or successors in interest, or its or their contracted operators (all of the foregoing individually and collectively "Operator") files a suit seeking judicial invalidation of this Agreement or if this Agreement is judicially determined to be invalid, the filing of such suit or determination has the same effect as an election by an Operator to terminate this Agreement under paragraph 4.

Accrued Payments.

- 6.1 Except, as provided in paragraph 12 below, CSX remains responsible for all amounts, including those that may be found to be due pursuant to paragraph 8, accrued and unpaid under this Agreement before the date of any termination under paragraph 4 or this paragraph 6.
- 6.2 In the event of termination or expiry after January 30, 1998 or Ground Breaking, whichever occurs earlier, under paragraph 4 or 6, all payments which have accrued prior to such termination or expiry shall accelerate and become due and payable within 30 days. If the Operator does not make one or more payments contemplated under this Agreement within 30 business days following notice of arrearage by the City, the failure or refusal to do so will, unless disputed by the Operator, operates as an elective termination of the Agreement by CSX within the meaning of \$14\$, of the PD Plan of Development, which results in the expiration of the PD by its terms, without relieving the Operator of its obligation to make payments of amounts previously accrued. If the Operator and the City are in dispute regarding the amount of any Annual Payment, failure by the Operator to make such Annual Payment will not constitute an election to terminate this Agreement unless the Operator does not promptly remit any amounts adjudged by a court of competent jurisdiction or agreed to be owed to the City.
- 7. Records. CSX will maintain, or cause any other Operator to maintain, complete and adequate records of Truck entries and exits for the three-year calendar years most recently concluded so that the City can ascertain through Audit whether CSX has made the payments contemplated under this Agreement.

8. Audit.

8.1 Upon four (4) calendar days written notice to CSX, the City has the right, limited except as provided otherwise below, to once in any calendar year to audit the books and records of the Operator, relating to the number of Trucks entering and leaving the Facility ("Audit") during the previous calendar year. If the City does not perform an Audit for a particular calendar year, the City's next Audit may, at the City's option, also include such previously unaudited calendar year. If the City does not perform an Audit for two consecutive calendar years, the City's next Audit may, at the City's option, also include the two previous calendar years not previously audited. Audits will be conducted between the hours of 8 a.m. and 5 p.m. central standard time unless otherwise mutually agreed by the Operator and the City. The City has the right to perform Audits with its own forces or by an outside auditor selected by the City. The City will pay all costs for any Audit, and if the Audit was performed by an outside auditor, CSX will reimburse the City for half the reasonable costs of the Audit within 30 calendar days following invoice from the City. If, however, any Audit discloses that the Operator has understated the combined number of Truck entries to and exits from the Facility in connection

-.03/27

with the payments required under subparagraph 2.2 above by 7% or more, CSX will reimburse the City for all the reasonable costs of the Audit within 30 calendar days following invoice from the City.

004 100 1000 MO 00001050

- 8.2 If the Operator misstates by 5% or more the combined number of truck entries to and exits from the Facility, or fails to maintain complete and adequate records for Audit purposes, as required in paragraph 7 (individually and collectively a "Record Error"), the City may, at its option, perform an Audit once every calendar quarter for the balance of the year following the date of the Audit disclosing the Record Error. If one or more Audits disclose that no Record Error has occurred for a full calendar year, the City is no longer permitted to perform quarterly Audits unless and until a later Audit reveals a new Record Error or unless the City can show evidence of Fraud. The City will bear the full cost of any Audit over one per calendar year unless (i) the Audit discloses that the Operator has misstated the combined number of Truck entries to and exits from the Facility in connection with the payments required under subparagraph 2.2 above by 7% or more, or unless (ii) the state of the Operator's records or lack of records make it unreasonably difficult through Audit to achieve a reasonably accurate determination of the amount of payments required. In either such case, CSX will bear the full cost of any Audit(s).
- 9. Entire Agreement. This Agreement constitutes the entire agreement and understanding between CSX and the City with respect to the matters addressed in it. This Agreement supersedes and replaces all prior written or oral proposals, and all negotiations and agreements, whether express or implied. This Agreement may only be modified or amended by a written document signed by properly authorized individuals on behalf of CSX and the City.
- 10. <u>Notices</u>. Any notice required to be made under this Agreement must be sent by first class mail with sufficient postage affixed, by courier, or delivered in person to the individuals identified below, as follows:

If to the City, at:

Department of Planning and Development

121 North LaSalle Street City Hall, Room 1101 Chicago, Illinois 60602 Attention: Commissioner

With copies to:

Department of Law 121 North LaSalle Street City Hall, Room 511 Chicago, Illinois 60602

Attention: Corporation Counsel

If to CSX, at:

CSX Intermodal, Inc. 7000 w. 71st Street

Bedford Park, Illinois 60638 Attention: Michael A. Dougherty CSX Intermodal, Inc. 301 W. Bay Street Jacksonville, Florida 32202-4434

Either party may modify its notice address by written notice to the other party.

- 11. Governing Law. This Agreement is governed as to performance and interpretation in accordance with the laws of the State of Illinois. Each party irrevocably submits itself to the original jurisdiction of those cours located within Cook County, Illinois, with regard to any of this Agreement. If any action is brought by either party against the other connerming this Agreement, it must do so only in those course located within Cook County, Illinois.
- 12. Successors and Assigns. This Agreement shall be binding on, and shall inure to the benefit of CSX and its successors and assigns. If CSX transfers its interests in the Facility, the transferce will assume the rights and obligations of CSX contained in this Agreement, and CSX will be reliaved of all such obligations as of the date of such transfer.

SIGNED by their duly summarized officers, all as of the date set forth above:

CSX INTERMODAL, INC.

Name: Lester M. Passa

ATTEST:

By: Jecuto

CITY OF CHICAGO

Name: Christopher P. 2513

Its: Commissioner

- DOCUMENT & CHOOM COMMON DESIGNATION OF THE PROPERTY OF THE P

ORDINANCE

WHEREAS, about July 28, 1997 CSX Intermodal, Inc. (CSX) submitted to the City of Chicago an Application For An Amendment to the Zoning Ordinance. CSX seeks a Manufacturing Planned Development for the purpose of developing and building a truck/train intermodal facility (Facility) on property CSX controls lying generally within the City's 60th and Western Redevelopment Area (Redevelopment Area) established pursuant to the Tax Increment Allocation Redevelopment Act, 65 ILCS 5/11-74.4-1 et seq. (the Act); and

WHEREAS, while the Facility is expected to produce economic benefits for the City as a whole, by its nature it may produce fewer job opportunities or other tangible benefits in the Redevelopment Area and surrounding communities than contemplated in the City's redevelopment plan for the area; and

WHEREAS, in connection with its proposed Facility CSX proposes to furnish certain funds in the Redevelopment Area and surrounding communities, to be administered by the City, to foster further economic development around its proposed Facility in the area bounded by Racine and California Avenues, 55th and 64th Streets, and

WHEREAS, the City desires to accept these funds and to use them for that purpose in the area proposed, now therefore,

BE IT ORDAINED BY THE CITY COUNCIL OF THE CITY OF CHICAGO:

Section 1. The Commissioner of Planning is authorized to execute and the City Clerk to attest, subject to approval as to form and legality by the Corporation Counsel, a Neighborhood Investment Fund Agreement between the City of Chicago and CSX Intermodal, Inc. in substantially the form attached as Exhibit A.

FINANCE/CONTRACTS-DEPT PLANNING ;# 3/ 9

Any funds received pursuant to the Neighborhood Investment Fund Agreement are Section 2. to be placed into a Special Fund of the City of Chicago, budgeted and expended for purposes of cligible redevelopment project costs, as outlined in the Act, in the area bounded by Racine Avenue on the east, California Avenue on the west, 55th Street on the north, and 64th Street on the south.

This ordinance takes effect upon passage and approval. Section 3.



DEPARTMENT OF PLANNING AND DEVELOPMENT CITY OF CHICAGO

MEMORANDUM

To: The Honorable Pat Dowell

Chairman, Committee on the Budget and Government Operations

From: Maurice D. Cox

Commissioner

Department of Planning and Development

CC: Tiffany Sostrin

Mayor's Office of Intergovernmental Affairs

Date: November 18, 2019

Re: Request for Information from Annual Appropriation Committee Hearing

ID#: 54-11 MBE WBE

The attached information is in response to questions posed at our department's hearing on November 7, 2019 to discuss the proposed 2020 budget.

Alderman King asked for a break-down of MBE/WBE for Contracts; Waivers provided.

As requested, attached please find an updated MBE/WBE spend breakdown.

These numbers represent housing and economic development project construction spending for 2016 through Sept 2019. All of the numbers are made up of construction hard costs and are based on final close out expenditures for Multi-Family, TIF and Land Sales. These values represent final contract amounts over multiple years and up to Sept 30, 2019. Please note, the 2019 M/WBE spending for Multi-Family Housing projects is not reflected in this data because the Department of Housing (DOH) began administering it as of the first of the year. It is being provided to you under a separate submission for DOH. No waivers were provided.

As always, please let me know if you have any further questions.

| PROJECT NAME/MBE SUB NAME | | MBE % DAL/ACTUAL % ACHIEVED/ CONTRACT AMOUNT | AF | RICAN AMERICAN AMOUNT | ASIAN | HISPANIC |
|-----------------------------------|----------|----------------------------------------------|----------------------------|--------------------------|-------|----------|
| RUSH UNIVERSITY MEDICAL CENTER | ₹ | 24.0/24.4 | | | | |
| | \$ | 542,355,000 | | | | |
| 1st Priority Elevator Co. | т | | \$ | 2,982,951.80 | | |
| A&L Products&Services | | | \$ | 268,123.72 | | |
| Abby Suppl | / | | \$ | 16,702.52 | | |
| Able Fuel Oil, Inc, | ' | | \$\$\$\$\$\$\$\$\$\$\$\$\$ | 507,595.00 | | |
| Agee International | | | \$ | 884,248.00 | | |
| Ashlaur Construction | 1 | | \$ | 7,514.78 | | |
| Bo-Berg Communications | | | \$ | 985,568.00 | | |
| Bonaparte | | | \$ | 1,173,900.00 | | |
| Brown & Momen | | | \$ | 6,006,435.32 | | |
| Continental Painting & Decorating | 3 | | \$ | 1,146,437 | | |
| Diamond Waste and Recycling | j | | \$ | 15,575 | | |
| Dynamic Wrecking & Excav. | | | \$ | 33,947 | | |
| Evans Electric | | | \$ | 3,569,517 | | |
| Express Electric | | | \$ | 10,040,778 | | |
| Foster Electric | | | \$ | 2,354,354 | | |
| Garth Building Products | 3 | | | 1931709.32 | | |
| Glass Designers, Inc | | | | 89242 | | |
| II in One Contractors, Inc. | | | \$ | 4,457,686 | | |
| JSR Enterprises | 3 | | \$ \$ | 2,978,854 | | |
| Jewel Construction | | | \$ | 9,296 | | |
| Leeway Contractors, Inc | | | | 55142.67 | | |
| MSM Solutions | | | \$ | 742,396 | | |
| Namat Construction | | | \$ | 182,884.55 | | |
| Oakley Construction | | | \$ | 9,615,949 | | |
| Profasts | 3 | | \$ \$ \$ \$ \$ \$ \$ \$ | 251,241 | | |
| Professional Elevator Services | 3 | | \$ | 42,244 | | |
| Ross Mechanical | | | \$ | 250,837.00 | | |
| Sandsmith Construction | | | \$ | 3,532 | | |
| Terrell Materials | | | \$ | 1,224,591 | | |

2019 SUMMARY @ Jan 1 thru Sept 30, 2019

MBE ETHNICITY

| MBE ETHNICITY | | | | | | | |
|---------------------------------|-----------------------------------------------|----------------|---------------------------|-------------------------------|-----------|-----|-----------|
| PROJECT NAME/MBE SUB NAME | MBE % GOAL/ACTUAL % ACHIEVED/ CONTRACT AMOUNT | AF | FRICAN AMERICAN AMOUNT | | ASIAN | | HISPANIC |
| Tri-Star Supply, Inc. | | \$ | 5,464,727 | | | | |
| US Architectural Glass & Metal | | \$ | 733,350 | | | | |
| Unique Casework Installation | | \$ \$ \$ | 98,190 | | | | |
| Virmac Services, Inc. | | \$ | 758,266 | | | | |
| Ampere Electric | | | | \$ | 5,402,384 | | |
| Black Dog Petroleum | | | | \$ | 37,832 | | |
| Chakra, Inc | | | | \$ \$ \$ \$ \$ \$ \$ \$ \$ \$ | 928,593 | | |
| Sachi, Inc. | | | | \$ | 1,547,572 | | |
| Electro Kinectics | | | | \$ | 110,482 | | |
| Nak-Man Corporation | | | | \$ | 3,125,800 | | |
| Pace Systems | | | | \$ | 2,154,476 | | |
| Martinez Pre-Cast | | | | \$ | 2,372,009 | | |
| Ram Fire Protection | | | | \$ | 123,354 | | |
| Strut & Fastner Supply | | | | \$ | 6,863 | | |
| ACCH, Inc. | | | | | | \$ | 239,945 |
| Alliance Companies | | | | | | \$ | 7,351,745 |
| Araiza Corporation | | | | | | \$ | 420,676 |
| Achitectural Systems, Inc. | | | | | | \$ | 129,672 |
| ASC Insulation & Fireproofing | | | | | | \$ | 1,231,360 |
| Chicago Construction | | | | | | \$ | 47,576 |
| Chicago United Industries | | | | | | \$ | 522,504 |
| City Lights | | | | | | \$ | 255,738 |
| Corsico Construction | | | | | | \$ | 218,855 |
| Cutting Edge Electric | | | | | | \$ | 652,534 |
| Dekayo Corporation | | | | | | \$ | 1,195 |
| Delgado Erectors | | | | | | \$ | 7,744,213 |
| Diversified General Contractors | | | | | | \$ | 6,790,901 |
| DTI of Illinois | | | | | | \$ | 332,346 |
| Durango Painting | | | | | | *** | 271,207 |
| Elston Matetials | | | | | | \$ | 131,702 |
| Escarpita Construction | | | | | | \$ | 3,046,797 |

2019 SUMMARY @ Jan 1 thru Sept 30, 2019

MBE ETHNICITY

| MBE ETHNICITY | | | | | |
|--------------------------------------|----------------------------------------|------------------|---------------|------|------------|
| | MBE % GOAL/ACTUAL % ACHIEVED/ CONTRACT | AFRICAN AMERICAN | | | |
| PROJECT NAME/MBE SUB NAME | AMOUNT | AMOUNT | ASIAN | | HISPANIC |
| Fulletron Industrial Supply | | | | \$ | 2,799,172 |
| GG Connections | | | | \$ | 1,161 |
| Galaxy | | | | | 17,020 |
| Garco Enterprises | | | | \$ | 7,423,579 |
| H & P Contractor, Inc. | | | | \$ | 62,858 |
| Industrial Fence | | | | \$ | 114,645 |
| Legacy Painting | | | | \$ | 780,486 |
| MW Powell | | | | \$ | 328,723 |
| Market Contracting | | | | \$ | 1,543 |
| Martinez Frog | | | | \$ | 30,290 |
| Mercommbe, Inc. | | | | \$ | 2,080 |
| MZI Building Services | | | | \$ | 67,735 |
| NES, Inc. | | | | \$ | 2,058,036 |
| Ornelas Construction Supply | | | | \$ | 2,112,470 |
| PanAmerican Construction | | | | \$ | 14,863 |
| Paniagua Group | | | | \$ | 158,854 |
| PCS Power & Communications Solutions | | | | \$ | 817,658 |
| Pinto Construction | | | | \$ | 595,025 |
| Quantum Crossing | | | | \$ | 2,307,359 |
| R & I Ornamental Iron | | | | \$ | 87,814 |
| Reyes Group | | | | \$ | 969,255 |
| Royal Crane Service | | | | \$ | 81,744 |
| RT Materials | | | | \$ | 3,640 |
| S & M Carpets | | | | \$ | 72,902 |
| Sanchez Paving | | | | \$ | 117,569 |
| Truck King Hauling | | | | \$ | 153,926 |
| Universal Insulation | | | | **** | 4,912,749 |
| Universal Ironworks | | | | \$ | 20,166 |
| Vargas Mechanical | | | | \$ | 2,227,035 |
| Weld Tech | | | | \$ | 22,900 |
| SUBTOTAL | | \$ 58,883,786 | \$ 15,809,364 | ! \$ | 57,752,224 |

2019 SUMMARY @ Jan 1 thru Sept 30, 2019

MBE ETHNICITY

| PROJECT NAME/MBE SUB NAME | MBE % DAL/ACTUAL % ACHIEVED/ CONTRACT AMOUNT | Al | FRICAN AMERICAN AMOUNT | ASIAN | HISPANIC |
|-----------------------------------|----------------------------------------------|----|---------------------------|------------------|------------------|
| SWEDISH COVENANT HOSPITAL | 24.0/31.3 | | | | |
| | \$ 9,070,888 | | | | |
| Escarpita Construction | | | | | \$ 752,166 |
| Ornelas Construction Supply | | | | | \$ 884,156 |
| Universal Insulation | | | | | \$ 179,811 |
| Gim Electric | | | | \$ 569,825 | |
| US Architectural Glass And Metal | | \$ | 177,325 | | |
| Continental Painting & Decorating | | \$ | 99,888 | | |
| Complete Mechanical Piping | | \$ | 176,437 | | |
| SUBTOTAL | | \$ | 453,650 | \$ 569,825 | \$ 1,816,133 |
| MBE GRAND TOTAL | | \$ | 59,337,436 | \$ 16,379,189 | \$ 59,568,357 |

| WBE ETHNICITY | | | | | | | | |
|-----------------------------------------------|----|----------------------------------------------|----|---------------------------|---------------|-----------------|----------------------------------|--------------------|
| PROJECT NAME/WBE SUB NAME | G | WBE % DAL/ACTUAL % ACHIEVED/ CONTRACT AMOUNT | Al | FRICAN AMERICAN AMOUNT | ASIAN | HISPANIC | WHI | TE/CAUCASIAN |
| RUSH UNIVERSITY MEDICAL CENTER | | 4.0/4.9 | | | | | | |
| | \$ | 542,355,000 | | | | | | |
| C& G Construction Supply | | | \$ | 336,678 | | | | |
| EE Bailey Bldg. Supply | | | \$ | 1,389,973 | | | | |
| E. King Construction | | | \$ | 758,259 | | | | |
| Garth Building Products | | | \$ | 698,200 | | | | |
| Jewel Construction | | | \$ | 2,011,029 | | | | |
| Unique Casework Installation | | | \$ | 258,247 | | | | |
| Coleman Fire Proof Door | | | | | \$ 119,649 | | | |
| Chicago Pipe and Boiler | | | | | | \$ 674,894 | | |
| Forming Concepts | | | | | | \$ 397,789 | | |
| Fullerton Industrial Supply | | | | | | \$ 797,658 | | |
| Lizzy Lift | | | | | | \$ 11,366 | | |
| Luisa De Roo Architecture | | | | | | \$ 658,832 | | |
| Mecommbe, Inc. | | | | | | \$ 1,040,679 | | |
| Advanced Supply | | | | | | | \$ | 6,698 |
| Ambar, Inc. Andersen Concrete Plumbing | | | | | | | \$ | 5,224 |
| Andersen Concrete Flambing Argo Summit Supply | | | | | | | Φ \$ | 300,862 901,061 |
| Beckit, Inc. | | | | | | | \$ | 1,561 |
| Bigane Paving, Inc. | | | | | | | \$ | 160,178 |
| Boswell Building Contractors | | | | | | | \$ | 1,444,684 |
| Bourbon Tile & Marble Brennan Steel, Inc. | | | | | | | \$ | 639,619 246,167 |
| Canino Electric | | | | | | | φ \$ | 467,463 |
| Central States Manfacturing & Sales | | | | | | | \$ \$ \$ \$ \$ \$ \$ \$ \$ \$ \$ | 349,485 |
| Crouch Seranko Masonry | | | | | | | \$ | 1,566,071 |
| CT Mechanical | | | | | | | \$ | 1,089,237 |

| | GOAL/ACTUAL % ACHIEVED/ CONTRACT | AFRICAN AMERICAN | | | | |
|------------------------------------------------------|----------------------------------|------------------|-------|----------|----------------------------------|----------------|
| PROJECT NAME/WBE SUB NAME | AMOUNT | AMOUNT | ASIAN | HISPANIC | | E/CAUCASIAI |
| Davis Mechanical | | | | | \$ | 80,96 |
| Evergreen Supply Every Blooming Industrial Supply | | | | | \$ | 242,74 8,37 |
| General Ceilings of IL | | | | | Φ \$ | 50,12 |
| Great Lakes Metals Corp | | | | | \$ | 5,63 |
| Jade Carpentry | | | | | \$ | 714,59 |
| J-MAČ | | | | | \$ | 61 |
| JNS Trucking | | | | | \$ | 50,29 |
| KBI Custom Case | | | | | \$ | 65,87 |
| Kedmont Waterproofing | | | | | \$ | 426,85 |
| Lady Lift | | | | | \$ \$ \$ \$ \$ \$ \$ \$ \$ \$ \$ | 130,99 |
| LaGrange Crane Service Laural Supply | | | | | Φ 2 | 74,63 15,83 |
| Leyden Electric | | | | | \$ | 1,403,00 |
| Luisa Roo Architecture | | | | | \$ | 714,85 |
| Luise, Inc | | | | | \$ | 24,28 |
| MA Steel Erectors | | | | | \$ | 488,41 |
| Maywood Industries | | | | | \$ | 4,60 |
| Midco Electric | | | | | \$ | 819,62 |
| Occupational Training & Supply | | | | | \$ | 59,78 |
| Ogeden Avenue Materials | | | | | \$ | 56,80 |
| Oui Oui Enterprises | | | | | \$ | 87,14 |
| RHL Insulation | | | | | \$ | 105,26 |
| Reese Recreation Products | | | | | \$ | 43,35 |
| Roughneck Concrete Drilling | | | | | \$ | 206,52 |
| Shorestone Group | | | | | \$ | 25 |
| Stevenson Crane | | | | | \$ | 841,89 |
| TAC Construction | | | | | \$ | 42,13 |

| PROJECT NAME/WBE SUB NAME | WBE % GOAL/ACTUAL % ACHIEVED/ CONTRACT AMOUNT | AFRIC | CAN AMERICAN AMOUNT | ASIAN | | HISPANIC | WHIT | ΓΕ/CAUCASIAN |
|-----------------------------------|-----------------------------------------------|-------|------------------------|---------------|----------|-----------|------|--------------|
| Teleplus, Inc. | | | | | | | \$ | 535,197 |
| Window Treatments | | | | | | | \$ | 6,250 |
| Wolf Electric Supply | | | | | | | \$ | 3,163,317 |
| SUBTOTAL | | \$ | 5,452,386 | \$ 119,649 | \$ | 3,581,218 | \$ | 17,648,552 |
| SWEDISH COVENANT HOSPITAL | 4.0/9.0 | | | | | | | |
| | \$ 9,070,888 | | | | | | | |
| Evergreen Supply | | | | | | | \$ | 65,194 |
| Crouch -Seranko Masonry | | | | | | | \$ | 114,021 |
| Terry Plumbing Mercommbe, Inc. | | | | | Ф | 13,616 | \$ | 554,313 |
| Argo Supply | | | | | \$ \$ | 69,124 | | |
| SUBTOTAL | | \$ | | \$ | \$ | 82,740 | \$ | 733,528 |
| WBE GRAND TOTAL | | \$ | 5,452,386 | \$ 119,649 | \$ | 3,663,958 | \$ | 18,382,080 |

| PROJECT NAME/MBE SUB NAME | GOAL AC CO | MBE % OAL/ACTUAL % ACHIEVED/ CONTRACT AMOUNT | | RICAN AMERICAN AMOUNT | ASIAN | HISPANIC | NATIVE AMERICAN |
|---------------------------------------------------------------------------------------------------------------------------------------|------------------|----------------------------------------------|----------------|-----------------------------------------|---------|------------------------|-----------------|
| NEW WEST ENGLEWOOD HOMES SCA | 26 | 6.0/37.2 | | | | | |
| | \$ | 3,930,955 | | | | | |
| Tolbert's Roofing | | | \$ | 75,276.00 | | | |
| Ashlaur Construction | | | \$ | 210,410.00 | | | |
| Taylor Electric | | | \$ | 306,000.00 | | | |
| JLL Construction | | | \$ | 390,081.00 | | | |
| MSM Solutions | | | \$ | 69,300 | | | |
| Sanchez Construction | | | | | | \$ 22,000 | |
| Rocha Plumbing | | | | | | \$ 387,750 | |
| SUBTOTAL | | | | | | | |
| NFW/RERRY PΔRK ΔPTS 1353 & 1357 S | 24 | 4 0/24 2 | \$ | 1,051,067 | \$ - | \$ 409,750 | \$ - |
| NEWBERRY PARK APTS 1353 & 1357 S | | 4.0/24.2 | \$ | 1,051,067 | \$ _ | \$ 409,750 | \$ - |
| | \$ | 4.0/24.2 5,222,291 | | | \$ - | \$ 409,750 | \$ - |
| NEWBERRY PARK APTS 1353 & 1357 S Taylor Electric MSM Solutions | | | \$ | 1,051,067 496,368 412,664 | \$ - | \$ 409,750 | \$ - |
| Taylor Electric MSM Solutions Ashlaur Construction | | | \$ \$ \$ | 496,368 412,664 234,893 | \$ - | | \$ - |
| Taylor Electric MSM Solutions Ashlaur Construction Alexander Construction Group | | | \$ | 496,368 412,664 | \$ - | \$ 22,505 | \$ - |
| Taylor Electric MSM Solutions Ashlaur Construction Alexander Construction Group Legna Ironworks | | | \$ \$ \$ | 496,368 412,664 234,893 | \$ - | | \$ - |
| Taylor Electric MSM Solutions Ashlaur Construction Alexander Construction Group | | | \$ \$ \$ | 496,368 412,664 234,893 | \$ - | \$ 22,505 | \$ - |
| Taylor Electric MSM Solutions Ashlaur Construction Alexander Construction Group Legna Ironworks Technica Envrionmental | | | \$ \$ \$ \$ | 496,368 412,664 234,893 30,640 | - | \$ 22,505 68,517 | |
| Taylor Electric MSM Solutions Ashlaur Construction Alexander Construction Group Legna Ironworks Technica Envrionmental | \$ | 5,222,291 | \$ \$ \$ | 496,368 412,664 234,893 | - | \$ 22,505 | |
| Taylor Electric MSM Solutions Ashlaur Construction Alexander Construction Group Legna Ironworks Technica Envrionmental | \$ | 5,222,291 | \$ \$ \$ \$ | 496,368 412,664 234,893 30,640 | | \$ 22,505 68,517 | |
| Taylor Electric MSM Solutions Ashlaur Construction Alexander Construction Group Legna Ironworks Technica Envrionmental | \$ | 5,222,291 | \$ \$ \$ \$ | 496,368 412,664 234,893 30,640 | | \$ 22,505 68,517 | |

| MBE ETHNICITY | | | | | | |
|-----------------------------------|-----------------------------------------------|----------------|---------------------------|---------|---------------|-----------------|
| PROJECT NAME/MBE SUB NAME | MBE % GOAL/ACTUAL % ACHIEVED/ CONTRACT AMOUNT | AF | FRICAN AMERICAN AMOUNT | ASIAN | HISPANIC | NATIVE AMERICAN |
| Abby Supply | | | | | \$ 20,248 | |
| Cornerstone Property Rehab | | \$ | 79,120 | | | |
| SUBTOTAL | | \$ | 79,120 | \$ - | \$ 106,080 | \$ - |
| 3RD WARD PARADE OF HOMES 4516: | 24.0/40.3 | | | | | |
| | \$ 414,560 | | | | | |
| Genesis Const. & Carpentry | | \$ | 116,901 | | | |
| Sutton Group | | \$ \$ \$ | 10,000 | | | |
| TA Electrical Johnson and Lee | | \$ \$ | 19,100 20,965 | | | |
| | | | | | | |
| SUBTOTAL | | \$ | 166,966 | \$ - | \$ - | \$ - |
| CLYBOURN & DIVISION 454-468 W DIV | 24.0/27.4 | | | | | |
| | \$ 23,216,197 | | | | | |
| JLL Construction | | \$ | 1,475,714 | | | |
| M Cannon | | \$ | 449,454 | | | |
| US Architectural Glass & Metal | | \$ | 588,939 | | | |
| Ashlaur Construction | | \$ | 1,188,930 | | | |
| Express Electric Supply | | \$ | 449,000 | | | |
| PanAmerican Construction | | | | | \$ 961,754 | |
| Schimidt Steel | | | | | \$ 142,500 | |
| General Building Supply | | | | | \$ 125,737 | |
| Escorza Tile | | | | | \$ 523,802 | |
| | | | | | | Б 0 |

| MBE ETHNICITY | | | | | | | |
|-----------------------------------|----------------------|-----|----------------|---------------|-----------------|-----|--------------|
| | MBE % | | | | | | |
| | GOAL/ACTUAL % | | | | | | |
| | ACHIEVED/ | | | | | | |
| | CONTRACT | AFF | RICAN AMERICAN | | | | |
| PROJECT NAME/MBE SUB NAME | AMOUNT | | AMOUNT | ASIAN | HISPANIC | NAT | IVE AMERICAN |
| RAM Fire Protection | | | | \$ 443,800 | | | |
| | | | | | | | |
| SUBTOTAL | | \$ | 4,152,037 | \$ 443,800 | \$ 1,753,793 | \$ | - |
| CHICAGO CHILDREN'S THEATER | 24.0/26.3 | | | | | | |
| | \$ 5,585,771 | | | | | | |
| Bridgeport Steel Sales | | \$ | 56,600 | | | | |
| Continental Painting & Decorating | | \$ | 73,843 | | | | |
| II in One Contractors-Crecrete | | \$ | 262,034 | | | | |
| II in One Contractors-Masonry | | \$ | 291,742 | | | | |
| JLL Construction Services | | \$ | 51,850 | | | | |
| MJC Demolition | | \$ | 131,854 | | | | |
| Millennium Contracting | | | | \$ 69,000 | | | |
| H&P Contractor | | | | | \$ 454,970 | | |
| Sanchez Construction Services | | | | | \$ 18,180 | | |
| VEI Solutions | | | | | \$ 28,618 | | |
| American Metal Manufacturing | | | | | | \$ | 32,026 |
| SUBTOTAL | | \$ | 867,924 | \$ 69,000 | \$ 501,768 | \$ | 32,026 |
| Ibuilders | | | | | \$ 1,400,000 | | |
| JM Polcurr | | | | | \$ 1,602,947 | | |
| MW Powell | | | | | \$ 258,516 | | |
| Tecnica Enviornmental | | | | | \$ 421,205 | | |
| | | | | | | | |
| SUBTOTAL | | \$ | - | \$ - | \$ 3,682,667 | \$ | - |

| MBE ETHNICITY | | | | | | | | |
|-----------------------------------------------------------------------------------------------------------------------|-----------------------------------------------|----------------|---------------------------------|-----|---------|----------------|------------------------------------------|-----------------|
| PROJECT NAME/MBE SUB NAME | MBE % GOAL/ACTUAL % ACHIEVED/ CONTRACT AMOUNT | | RICAN AMERICAN AMOUNT | | ASIAN | | HISPANIC | NATIVE AMERICAN |
| ST EDMUNDS OASIS LLC | 24.0/25.7 | | | | | | | |
| | \$ 16,321,918 | 3 | | | | | | |
| Ashlaur Construction G Square Electrical Contractors Gilco Mechanical Contractors Maxwell Services Drive Construction | | \$ \$ \$ | 1,039,512 301,900 504,245 | | | \$ | 696,150 1,659,949 | |
| SUBTOTAL | | \$ | 1,845,657 | \$ | - | \$ | 2,356,099 | \$ - |
| HARVEST HOMES | 24.0/32.8 \$ 11,102,390 |) | | | | | | |
| L & S Masonry Inc. Nia Architects Geo Services MW Powell Co. Morfin Construction Paniagua | | \$ \$ | 1,302,277 441,037 | | | \$ \$ \$ | 791,003 301,820 538,124 266,000 | |
| SUBTOTAL | | \$ | 1,743,314 | .\$ | | \$ | 1,896,947 | \$ - |
| CARLING HOTEL | 24.0/29.7 \$ 11,107,840 | · | 1,170,017 | Ψ | | Ψ | 1,000,041 | |
| Ashlaur Diamond Waste JLL JM Polcurr McFarleneDouglass | | \$ \$ \$ | 217,744 14,528 78,853 | | | \$ | 1,174,771 8,500 | |
| MSM Solutions RAM Fire Protection | | \$ | 1,307,692 | \$ | 251,600 | | | |

| MBE ETHNICITY | MBE % | | | | | | |
|---------------------------|-----------------------------------------|----|---------------------------|---------------|------------------|----|----------------|
| PROJECT NAME/MBE SUB NAME | GOAL/ACTUAL % ACHIEVED/ CONTRACT AMOUNT | Al | FRICAN AMERICAN AMOUNT | ASIAN | HISPANIC | N | ATIVE AMERICAN |
| Tolbert Roofing VEI | | \$ | 231,714 | | \$ 19,305 | | |
| SUBTOTAL | | \$ | 1,850,531 | \$ 251,600 | \$ 1,202,576 | \$ | <u> </u> |
| MBE GRAND TOTAL | | \$ | 12,931,181 | \$ 764,400 | \$ 10,103,755 | \$ | 32,026 |

| WBE ETHNICITY | | | | | | | | | |
|-----------------------------------------------------------------------------------------------|----|----------------------------------------------|----------|---------------------------|---------|---------|---|----------------|-----------------------------------|
| PROJECT NAME/WBE SUB NAME | | WBE % DAL/ACTUAL % ACHIEVED/ CONTRACT AMOUNT | AF | FRICAN AMERICAN AMOUNT | ASIAN | HISPANI | С | WHIT | E/CAUCASIAN |
| NEW WEST ENGLEWOOD HOMES SCA | \$ | 6.0/4.9 3,930,955 | | | | | | | |
| Art Dose Window Treatments, Inc. Cellcrete Decks C & G Construction Supply Valade | Υ | 3,330,333 | \$ | 40,080 | | | | \$ \$ \$ | 972 18,500 33,000 29,563 |
| CR Schmidt Commons Manufacturing A2 Landscaping | | | \$ | 3,615 | | | | \$ | 13,500 54,598 |
| SUBTOTAL | | | \$ | 43,695 | \$ - | \$ | - | \$ | 150,133 |
| NEWBERRY PARK APTS 1353 & 1357 S | \$ | 4.0/8.5 5,222,291 | | | | | | | |
| MBB Enterprises Garth Buidling Products Commons Manufacturing | | | \$ \$ | 60,000 28,132 | | | | \$ | 356,082 |
| SUBTOTAL | | | \$ | 88,132 | \$ - | \$ | - | \$ | 356,082 |
| RIDGE FIREHOUSE | \$ | 4.0/4.2 736,733 | | | | | | | |
| Evergreen Supply | | | | | | | | \$ | 30,734 |
| SUBTOTAL | | | \$ | - | \$ - | \$ | - | \$ | 30,734 |
| 3RD WARD PARADE OF HOMES 4516 | | 4.0/13.0 | | | | | | | |

| WBE ETHNICITY | | WBE % | | | | | | | |
|----------------------------------|----|--------------|----|----------------|----|---------|----------|------|-------------|
| | GC | OAL/ACTUAL % | | | | | | | |
| | | ACHIEVED/ | | | | | | | |
| | | CONTRACT | AF | RICAN AMERICAN | | | | | |
| PROJECT NAME/WBE SUB NAME | | AMOUNT | | AMOUNT | | ASIAN | HISPANIC | WHIT | E/CAUCASIAN |
| | \$ | 414,560 | | | | | | | |
| Simplee Removal | Y | 414,500 | \$ | 17,500 | | | | | |
| DMC | | | \$ | 36,559 | | | | | |
| DIVIC | | | Ψ | 00,000 | | | | | |
| SUBTOTAL | | | \$ | 54,059 | \$ | - | \$ - | \$ | - |
| CLYBOURN & DIVISION 454-468 W DI | | 4.0/5.1 | | | | | | | |
| | \$ | 23,216,197 | | | | | | | |
| Professional Associated | • | , , | | | | | | \$ | 64,760 |
| Window Treatments, Inc. | | | | | | | | \$ | 39,225 |
| C & G Construction Supply | | | \$ | 228,190 | | | | | |
| RHL Insulation | | | | | | | | \$ | 573,350 |
| Wolf Mechanical Industries | | | | | | | | \$ | 189,000 |
| Everlights Supply | | | | | | | | \$ | 85,000 |
| SUBTOTAL | | | \$ | 228,190 | \$ | - | \$ - | \$ | 951,335 |
| CHICAGO CHILDREN'S THEATER | | 4.0/13.0 | | | | | | | |
| | \$ | 5,585,771 | | | | | | | |
| Electro Kinetics | т | 0,000,11 | | | \$ | 116,131 | | | |
| C&G Construction Supply | | | \$ | 22,800 | Ψ | 110,101 | | | |
| Jolen Electric & Communication | | | * | ,000 | | | | \$ | 587,921 |
| | | | | | | | | • | |
| SUBTOTAL | | | \$ | 22,800 | \$ | 116,131 | \$ - | \$ | 587,921 |
| MIDWAY POINT SENIORS | | 4.0/4.0 | | | | | | | |
| | \$ | 14,078,215 | | | | | | | |
| RGH Heating & Cooling | | , | | | | | | \$ | 568,966 |

| WBE ETHNICITY | | | | | | | | |
|--------------------------------|----|----------------------------------------------|----|--------------------------|---------------|----------|-----|--------------|
| PROJECT NAME/WBE SUB NAME | GC | WBE % DAL/ACTUAL % ACHIEVED/ CONTRACT AMOUNT | AF | RICAN AMERICAN AMOUNT | ASIAN | HISPANIC | WHI | TE/CAUCASIAN |
| SUBTOTAL | _ | | \$ | - | \$ - | \$ - | \$ | 568,966 |
| ST EDMUNDS OASIS LLC | | 4.0/12.8 | | | | | | |
| | \$ | 16,321,918 | | | | | | |
| Fejedelem & Sons | 3 | | | | | | \$ | 2,095,713 |
| SUBTOTAL | | | \$ | - | \$ - | \$ - | \$ | 2,095,713 |
| HARVEST HOMES | \$ | 4.0/10.0 11,107,840 | | | | | | |
| R. W. Collins | | , , | | | | | \$ | 1,105,101 |
| SUBTOTAL | - | | \$ | - | \$ - | \$ - | \$ | 1,105,101 |
| CARLING HOTEL | | 4.0/10.3 | | | | | | |
| | \$ | 11,107,840 | | | | | | |
| MBB Enterprises C & G Suppl | | | \$ | 373,097 | | | \$ | 769,124 |
| SUBTOTAL | • | | \$ | 373,097 | \$ - | \$ - | \$ | 769,124 |
| WBE GRAND TOTAL | | | \$ | 809,973 | \$ 116,131 | \$ - | \$ | 5,510,008 |

| MBE ETHNICITY | | | | | | | | |
|-------------------------------------------------------|----|---------------------------------------|----------|--------------------------|----|-----------|----------------|--------------------|
| PROJECT NAME/MBE SUB NAME | G | MBE % DAL/ACTUAL % ACHIEVED/ CONTRACT | AF | RICAN AMERICAN AMOUNT | | ASIAN | | HISPANIC |
| 65TH INFANTRY VETERANS HOUSING | | 24.0/40.5 | | | | | | |
| | \$ | 11,139,507 | | | | | | |
| contract detail unavailable | Y | 11,133,307 | | | | | | |
| SUBTOTAL | | | \$ | - | \$ | - | \$ | - |
| RECLAIMING SOUTHWEST CHICAGO | | 24.0/61.1 | | | | | | |
| | \$ | 2,479,413 | | | | | | |
| Drive Construction | Υ | 2, 1, 3, 123 | | | | | \$ | 1,115,504 |
| Avalanche Plumbing | | | \$ | 223,100 | | | • | , -, |
| Etek Regrigeration, Heating & Cooling | | | \$ | 112,985 | | | | |
| Destiny Services | | | \$ | 62,800 | | | | |
| SUBTOTAL | | | \$ | 398,885 | \$ | | \$ | 1,115,504 |
| STERLING PARK APARTMENTS | | 24.0/20.6 | φ | 390,000 | φ | | φ | 1,110,004 |
| STERLING PARK APARTIVIENTS | , | 24.0/28.6 | | | | | | |
| Cymun an Flantwin | \$ | 45,875,104 | Φ | 125.042 | | | | |
| Express Electric Westside Transformation Construction | | | \$ \$ | 135,913 56,287 | | | | |
| Riteway Huggins Construction | | | \$ | 99,166 | | | | |
| Ashlaur Construction | | | \$ | 297,785 | | | | |
| Shawn Brown Enterprises, Inc. | | | \$ | 3,518,589 | | | | |
| Jade Mechanical | | | | | \$ | 1,525,895 | | |
| Elston Materials | | | | | | | \$ | 92,762 |
| Leon Construction | | | | | | | \$ | 643,952 |
| Market Contracting Services | | | | | | | \$ | 4,705,704 |
| ASC Fireproofing Uptown Decorating | | | | | | | \$ | 283,835 834,130 |
| Escorza Tile | | | | | | | φ \$ | 844,816 |
| Sanchez Construction Services | | | | | | | \$ \$ \$ | 49,300 |
| Sandoval Fencing | | | | | | | \$ | 26,170 |
| OUDTOTAL | | | Φ. | 4.407.740 | ø | 4 505 005 | Φ. | 7 400 000 |
| SUBTOTAL | | | \$ | 4,107,740 | \$ | 1,525,895 | \$ | 7,480,669 |

| MBE ETHNICITY | | | | | | | | |
|-------------------------------------------------------------------------------------------------------------------------------------------------------------------------------------------------------------------------------------------------------------------------------------------------------------------------------------------------------------------------------------------|----|--------------------------------------|-------------------------------------|----------------------------------------------------------------------------------------------------------------|----------|-------------------------------|----------------|------------------------------------------------------|
| PROJECT NAME/MBE SUB NAME | - | MBE % AL/ACTUAL % ACHIEVED/ CONTRACT | AF | RICAN AMERICAN AMOUNT | | ASIAN | | HISPANIC |
| UCAN PHASE I & II | | 24.0/40.5 | | | | | | |
| | \$ | 30,380,774 | | | | | | |
| Ampere Electric Ardmore Associates Continental Painting Cottage Grove Glass Dunigan Construction Express Electric Supply Johnson & Lee Live Wire Electrical Taylor Electric Company Trice Construction U.S. Architectural Glass & metal Pinto Construction RAM Fire Protection ASC Insulation & Fireproofing Diversified Const, Services Morfin Construction Sanchez Paving Schmidt Steel | | | \$ \$ \$ \$ \$ \$ \$ \$ \$ \$ \$ \$ | 15,650 225,255 474,130 1,245,665 46,800 1,477,095 128,000 446,572 2,074,652 902,193 | \$ \$ | 703,000 162,242 306,501 | \$ \$ \$ \$ \$ | 137,578 41,616 3,103,840 135,590 676,175 |
| SUBTOTAL | | | \$ | 7,036,012 | \$ | 1,171,743 | \$ | 4,094,799 |
| PARK PLACE FAMILY APARTMENTS | \$ | 24.0/25.1 20,966,701 | <i>T</i> | .,555,512 | <u>*</u> | .,,,. | * | -,,00 .,.00 |
| Namat Construction | • | , , , , , | \$ | 127,200 | | | | |
| Ashlaur Construction Co. | | | \$ | 1,225,476 | | | | |
| Electrical Resource Management, Inc. | | | \$ | 11,100 | | | | |
| Tate Transport, Inc. | | | \$ | 4,800 | | | | |
| MSM Solutions | | | \$ | 212,470 | | | | |
| C&G Supply Co. | | | \$ | 452,372 | | | | |

| MBE ETHNICITY | | | | | | | |
|----------------------------------------------------------------------------------------------------------------------------------------------------------|------------------------|---------------------------------------|----------|--------------------------|-------|-------------------------|-------------------------------------------------------------------------|
| PROJECT NAME/MBE SUB NAME | G | MBE % OAL/ACTUAL % ACHIEVED/ CONTRACT | AF | RICAN AMERICAN AMOUNT | ASIAN | | HISPANIC |
| US Architectural Glass & Meta | al | | \$ | 58,460 | | | |
| Leon Construction Co iBuilders Corporation Armor Sealing All Masonn Escorza Tile Durango Painting, Ind Sorelli Trucking, Co MW Powe | n g y e c. | | \$ | 725,730 | | \$ \$ \$ \$ \$ \$ \$ \$ | 113,340 101,370 699,020 466,960 423,170 8,744 193,130 |
| Midwestern Electric Legna Ironworks, Inc | | | | | | \$ \$ | 22,400 412,950 |
| SUBTOT | AL | | \$ | 2,817,608 | \$ | - \$ | 2,441,084 |
| QUAD COMMUNITY ARTS & REC. CENTER contract detail unavailal | \$ ble | 24.0/31.3 11,435,556 | | | | | |
| SUBTOT | AL | | \$ | - | \$ | - \$ | - |
| CASA QUERETARO contract detail unavailal | \$ ble | 24.0/28.1 12,202,591 | | | | | |
| SUBTOTA | AL | | \$ | - | \$ | - \$ | - |
| CITY GARDENS | \$ | 24.0/28.4 21,736,487 | | | | | |
| Dunigan Constructi AG Constructi | | | \$ \$ | 393,762 583,506 | | | |

| MBE ETHNICITY | | | | | | | |
|-----------------------------|----|---------------------------------------|----------------------------|-----------|-----------------|----------|---------------------|
| PROJECT NAME/MBE SUB NAME | G | MBE % DAL/ACTUAL % ACHIEVED/ CONTRACT | AFRICAN AMERICAN AMOUNT | | ASIAN | | HISPANIC |
| C & G Construction | | | \$ | 255,000 | | | |
| JJC Electric | ; | | \$ | 1,245,806 | | | |
| JLL Construction | | | \$ | 1,434,811 | | | |
| Ashlaur Construction | | | \$ | 353,854 | | | |
| MSM Solutions | | | \$ | 1,536,422 | | | |
| Legna Ironworks, Inc. | | | | | | \$ | 376,960 |
| SUBTOTAL | | | \$ | 5,803,161 | \$ | \$ | 376,960 |
| WINGS METRO | | 24.0/34.8 | | | | | |
| | \$ | 6,766,037 | | | | | |
| Ujamaa Construction | | | \$ | 1,080,700 | | | |
| RAM Fire Protection | | | | | \$ 98,055 | | |
| Market Contracting Services | | | | | | \$ | 1,059,865 |
| MW Powel | | | | | | \$ | 88,156 |
| Sanchez Paving | | | | | | \$ | 25,635 |
| SUBTOTAL | | | \$ | 1,080,700 | \$ 98,055 | \$ | 1,173,656 |
| BLOCK 37 RESIDENTIAL TOWER | | 24.0/26.7 | | | | | |
| | \$ | 123,803,574 | | | | | |
| Continental Painting | | | \$ | 2,650,082 | | | |
| Express Electric Supply | | | \$ | 1,586,956 | | | |
| Garth Building Products | | | \$ | 841,125 | | | |
| Granite Innovation, Inc. | | | | | \$ 1,194,137 | | |
| Mack Construction, LLC | | | | | \$ 475,023 | | |
| Meccor Industries | | | | | \$ 946,420 | _ | |
| A.L.L. Masonry | | | | | | \$ | 255,300 |
| Abitua Sewer, W & P | | | | | | \$ | 2,936,425 |
| Arch Systems, Inc. | | | | | | \$ | 178,444 |
| City Lights Dekayo Corp | | | | | | \$ \$ | 51,700 2,431,751 |
| Dekayo Corp | | | | | | Φ | 2,431,731 |

| MBE ETHNICITY | | | | | | |
|--------------------------------------|----------------------------------------|----------------|--------------------------|-----------------|----------------------|------------|
| PROJECT NAME/MBE SUB NAME | MBE % GOAL/ACTUAL % ACHIEVED/ CONTRACT | AF | RICAN AMERICAN AMOUNT | ASIAN | | HISPANIC |
| RAM Fire Protection | | | | \$ 163,877 | | |
| A & G Construction | | \$ | 446,288 | | | |
| Paniagua Group Inc. | | | | | \$ | 3,723 |
| Sanchez & Associates | | | | | \$ \$ \$ \$ | 13,326 |
| Morfin Construction | | | | | \$ | 94,151 |
| Toro Construction Corp. | | | | | \$ | 40,000 |
| SUBTOTAL | | \$ | 1,786,516 | \$ 163,877 | \$ | 151,200 |
| MONTCLARE SENIOR RESIDENCES LAWNDALE | 24.0/36.2 | | | | | |
| | \$ 18,798,072 | | | | | |
| Garth Building Products | . , , | \$ | 21,995 | | | |
| Gilco Mechanical Contractors | | \$ | 285,000 | | | |
| Trim's Trucking | | \$ | 157,355 | | | |
| MSM Solutions, Inc. | | \$ | 1,090,673 | | | |
| JJC Electric, LLC | | \$ | 1,375,707 | | | |
| Dunigan Construction, Inc. | | \$ | 1,896,816 | | | |
| Jerry & Son Roofing | | \$ | 264,000 | | | |
| US Architectural Glass & Metal | | \$ | 107,090 | | | |
| Thomas Mechanical | | | 468,000 | | | |
| W.E. Bishop and Company | | \$ | 298,000 | | | |
| Tate Transport | | \$ \$ \$ | 9,648 | | | |
| Unique Casework and Installations | | \$ | 209,647 | | | |
| Meccor Industries | | | | \$ 227,338 | | |
| General Building Supply, LLC | | | | | \$ | 4,200 |
| New Era Painting, Inc. | | | | | \$ | 46,900 |
| Escorza Tile | | | | | \$ \$ \$ | 137,000 |
| Universal Insulation | | | | | \$ | 130,000 |
| City Lights LTD | | | | | \$ | 70,965 |
| SUBTOTAL | | \$ | 6,183,931 | \$ 227,338 | \$ | 389,065 |
| MBE GRAND TOTAL | | \$ | 34,292,715 | \$ 5,802,488 | \$ | 42,623,184 |

WBE ETHNICITY

CITY OF CHICAGO DEPARTMENT OF PLANNING AND DEVELOPMENT WBE DATA

2017 SUMMARY @ Jan 1 thru Dec 31, 2017

WBE %
GOAL/ACTUAL %

| PROJECT NAME/WBE SUB NAME | ACHIEVED/ CONTRACT AMOUNT | AFRICAN AMERICAN AMOUNT | ASIAN | HISPANIC | WHITE/CAUCASIAN |
|--------------------------------------|---------------------------------|----------------------------|-------|----------|-----------------|
| 65TH INFANTRY VETERANS HOUSING | 4.0/4.1 | | | | |
| | \$ 11,139,507 | | | | |
| contract detail unavailable | | | | | |
| | | | | | |
| SUBTOTAL | | \$ - | \$ - | \$ - | |
| RECLAIMING SOUTHWEST CHICAGO | 4.0/4.7 | | | | |
| 9 | \$ 2,479,413 | | | | |
| Driven Fence | , , | | | | \$ 9,227 |
| Underland Architectural | | | | | \$ 8,000 |
| Window Treatments | | | | | \$ 41,725 |
| Christy Webber | | • | | | \$ 8,830 |
| Commons Manufacturing | | \$ 9,687 \$ 39,582 | | | |
| C & G Construction Supply | | \$ 39,582 | | | |
| | | | | | |
| SUBTOTAL | | \$ 49,269 | \$ - | \$ - | \$ 67,782 |
| STERLING PARK APARTMENTS | 4.0/4.7 | | | | |
| | \$ 45,875,104 | | | | |
| Evergreen Supply Co. | | | | | \$ 144,000 |
| Edon Construction | | | | | \$ 1,408,713 |
| RHL Insulation | | | | | \$ 85,600 |
| Atrium, Inc. | | | | | \$ 88,339 |
| Window Treatments | | Φ 400 400 | | | \$ 61,900 |
| C & G Construction Supply | | \$ 129,426 | | | |
| Ryans Cleaning Allpoints Security | | \$ 158,963 \$ 57,443 | | | |
| Alipoints Security | | Ψ 37,443 | | | |

| WBE ETHNICITY | | | | | | | | | | |
|--------------------------------------------------------------------------------------------------------------------------------------------------------------------------------------------------------------------------------------------------------------------------------------------------------------------------------------------------------------------------------------------------------------------------------------------------------------------------------------------------------------------------------------------------------------------------------------------------------------------------------------------------------------------------------------------------------------------------------------------------------------------------------------------------------------------------------------------------------------------------------------------------------------------------------------------------------------------------------------------------------------------------------------------------------------------------------------------------------------------------------------------------------------------------------------------------------------------------------------------------------------------------------------------------------------------------------------------------------------------------------------------------------------------------------------------------------------------------------------------------------------------------------------------------------------------------------------------------------------------------------------------------------------------------------------------------------------------------------------------------------------------------------------------------------------------------------------------------------------------------------------------------------------------------------------------------------------------------------------------------------------------------------------------------------------------------------------------------------------------------------|--------|-------------------------------------------|----------|------------------------|----|-------|----------|--------|----------|-------------|
| PROJECT NAME/WBE SUB NAME | A C | WBE % AL/ACTUAL % CHIEVED/ ONTRACT AMOUNT | AFRIG | CAN AMERICAN AMOUNT | | ASIAN | н | SPANIC | WHIT | E/CAUCASIAN |
| SUBTOTAL | | | \$ | 345,832 | \$ | | \$ | | \$ | 1,788,552 |
| UCAN PHASE I & II | | 4.0/5.9 | <u> </u> | 0.10,002 | | | <u> </u> | | <u> </u> | 1,100,002 |
| OCAN FITASE I & II | \$ | 30,380,774 | | | | | | | | |
| Bourbon Tile & Marble | | 30,380,774 | | | | | | | \$ | 106,882 |
| C & G Construction | | | \$ | 191,939 | | | | | Ψ | 100,002 |
| C.R. Schmidt | | | · | • | | | | | \$ | 170,500 |
| DuSable Construction | | | | | | | | | \$ | 464,693 |
| Great Lakes Landscaping | | | | | | | | | \$ | 752,916 |
| Wolf Electric | ; | | | | | | | | \$ | 117,600 |
| | | | | | | | | | | |
| SUBTOTAL | | | \$ | 191,939 | \$ | - | \$ | - | \$ | 1,612,591 |
| PARK PLACE FAMILY APARTMENTS | | 4.0/5.4 | | | | | | | | |
| | \$ | 20,966,701 | | | | | | | | |
| E. King | ı | | \$ | 235,098 | | | | | | |
| Briar Patch Landscaping | l | | \$ | 317,500 | | | | | | |
| Cellcrete Decks | | | · | , | | | | | \$ | 75,000 |
| Every Bloomin Industrial Supply, Inc. | | | | | | | | | \$ | 23,881 |
| Valade Heating & Cooling | | | | | | | | | \$ | 240,482 |
| Window Treatments, Inc. | | | | | | | | | \$ | 110,000 |
| Midco Supply | | | | | | | | | \$ | 4,500 |
| C.R.Schmidt | | | | | | | | | \$ | 135,343 |
| | | | | | | | | | | |
| SUBTOTAL | | | \$ | 552,598 | \$ | _ | \$ | _ | \$ | 589,206 |
| QUAD COMMUNITY ARTS & REC. CENTER | | 4.0/5.1 | • | | • | | <u> </u> | | | |
| Company of the control of the contro | \$ | 11,435,556 | | | | | | | | |
| contract detail unavailable | - | 11, 100,000 | | | | | | | | |
| | | | | | | | | | | |

| WBE ETHNICITY | | | | | | | | |
|------------------|-----------------------------------------|-----------------------------------------------|-----|-------------------------|---------|----------|----------|-------------------|
| PROJECT NAME/WBE | SUB NAME | WBE % GOAL/ACTUAL % ACHIEVED/ CONTRACT AMOUNT | AFR | ICAN AMERICAN AMOUNT | ASIAN | HISPANIC | WHI | TE/CAUCASIAN |
| | | | | | | | | |
| | SUBTOTAL | | \$ | - | \$ - | \$ - | | |
| CASA QUERETARO | | 4.0/3.7 \$ 12,202,591 | | | | | | |
| | contract detail unavailable | · | | | | | | |
| | SUBTOTAL | | \$ | - | \$ - | \$ - | | |
| CITY GARDENS | | 4.0/8.4 \$ 21,736,487 | | | | | | |
| | Edon Construction Commons Manufacturing | | \$ | 32,165 | | | \$ | 1,264,580 |
| | A-2 Landscape Const. | | | | | | \$ | 410,604 |
| | Art Dose | | | | | | \$ | 4,196 |
| | Window Treatments | | | | | | \$ | 45,800 |
| | Flood Testing | | | | | | \$ | 62,962 |
| | SUBTOTAL | | \$ | 32,165 | \$ - | \$ - | \$ | 1,788,142 |
| WINGS METRO | | 4.0/7.1 \$ 6,766,037 | | | | | | |
| | Great Lakes Landscaping | , , | | | | | \$ | 32,680 |
| | National Painting | | | | | | \$ | 97,106 |
| | Q.C. Enterprises | | | | | | \$ | 200,358 |
| | KBI Custom Case Nu Toys | | | | | | \$ \$ | 101,317 51,228 |
| | SUBTOTAL | | \$ | - | \$ - | \$ - | \$ | 482,689 |

| WBE ETHNICITY | | | | | |
|-----------------------------------------------------------------------------|-----------------------------------------------|----------------------------|-------|----------|---------------------------------------|
| PROJECT NAME/WBE SUB NAME | WBE % GOAL/ACTUAL % ACHIEVED/ CONTRACT AMOUNT | AFRICAN AMERICAN AMOUNT | ASIAN | HISPANIC | WHITE/CAUCASIAN |
| BLOCK 37 RESIDENTIAL TOWER | 4.0/5.3 | | | | |
| | \$ 123,803,574 | | | | |
| Ambar, Inc. Kedmont Waterproofing | | | | | \$ 5,900,698 \$ 605,203 |
| SUBTOTAL | | \$ - | \$ - | \$ - | \$ 6,505,901 |
| WENDY'S RESTAURANT | 4.0/15.4 | Ψ - | Ψ - | Ψ - | φ 0,303,901 |
| WEINDY 5 RESTAURANT | \$ 167,157 | | | | |
| contract detail unavailable | 3 107,137 | | | | |
| SUBTOTAL | | \$ - | \$ - | \$ - | \$ - |
| NEWBERRY PARK APARTMENTS | 4.0/8.5 | | | | |
| included in 2018 report | | | | | |
| SUBTOTAL | | \$ - | \$ - | \$ - | \$ - |
| ENGLEWOOD SQUARE | 4.0/10.4 \$ 7,952,159 | | | | |
| DuSable Construction May Aire Heating & Air Conditioning Driven Fence | | | | | \$ 199,500 \$ 608,398 \$ 21,800 |
| SUBTOTAL | | \$ - | \$ - | \$ - | \$ 829,698 |
| MONTCLARE SENIOR RESIDENCES LAWNDALE | 4.0/4.4 \$ 18,798,072 | | | | |
| LaGrange Crane Service, Inc. | | | | | \$ 121,247 |

2017 SUMMARY @ Jan 1 thru Dec 31, 2017

| WBE ETHNICITY | | • | • | | | | • | | • |
|----------------------------|-----------------------------------------------|-----------|------------------|----|------|----|----------|------|-------------|
| PROJECT NAME/WBE SUB NAME | WBE % GOAL/ACTUAL % ACHIEVED/ CONTRACT AMOUNT | AFRICAN A | AMERICAN DUNT | AS | SIAN | ı | HISPANIC | WHIT | E/CAUCASIAN |
| Mid-America Steel Erectors | | | | | | | | \$ | 392,304 |
| Midco Electric Supply | | | | | | | | \$ | 69,000 |
| Evergreen Supply Company | | | | | | | | \$ | 86,400 |
| Cellcrete Decks | | | | | | | | \$ | 144,013 |
| Window Treatments | | | | | | | | \$ | 13,000 |
| SUBTOTAL | | \$ | - | \$ | - | \$ | _ | \$ | 825,964 |
| WBE GRAND TOTAL | | \$ | 1,171,803 | \$ | - | \$ | - | \$ | 14,490,525 |

\$ 15,662,328

| MBE ETHNICITY | | | | | | | | |
|---------------------------------------|-----------------------------------------------|-----------|----------|----------------------------|-------|---|----|-----------|
| PROJECT NAME/MBE SUB NAME | MBE % GOAL/ACTUAL % ACHIEVED/ CONTRACT AMOUNT | | A | AFRICAN AMERICAN AMOUNT | ASIAN | | | HISPANIC |
| WEST HUMBOLDT PARK | | 24.0/43.9 | | | | | | |
| | \$ | 3,583,754 | | | | | | |
| E King | | | \$ | 2,000 | | | | |
| S & D Masonry | | | \$ | 60,850 | | | | |
| MSM Solutions | | | \$ | 288,825 | | | | |
| Garces Plumbing | | | | | | | \$ | 340,599 |
| Bridgeport Steel | | | \$ | 17,400 | | | | |
| Dumex Construction | | | | | | | \$ | 219,012 |
| MW Powell | | | | | | | \$ | 112,683 |
| R & R Glass | | | \$ | 136,118 | | | | |
| MSM Solutions General Building Supply | | | \$ | 288,825 | | | \$ | 96,000 |
| Security Fencing | | | \$ | 12,275 | | | Ф | 90,000 |
| occurry, crising | | | * | , 0 | | | | |
| SUBTOTAL | | | \$ | 806,293 | \$ | - | \$ | 768,294 |
| VIENA BEEF RELOCATION | | 24.0/33.1 | | | | | | |
| | \$ | 5,343,000 | | | | | | |
| Windy City Contracting | | | _ | | | | \$ | 392,499 |
| Express Electric Franks Masonry | | | \$ \$ | 6,059 166,273 | | | | |
| Schmidt Steel | | | Ψ | 100,273 | | | \$ | 450,000 |
| Vario Graphics | | | \$ | 400,000 | | | • | , |
| PanAmerican | | | | | | | \$ | 352,176 |
| | | | | | | | | |
| SUBTOTAL | | | \$ | 572,332 | \$ | - | \$ | 1,194,675 |
| SANGAMON TERRANCE SR. APTS | | 24.0/29.1 | | , | | | - | , - , , |
| | \$ | 4,957,071 | | | | | | |
| | т | ., | | | | | | |

| MBE ETHNICITY | | | | | | | | |
|----------------------------------------------|----|---------------------------------------------|----------|--------------------------|----|--------|----------|-----------|
| PROJECT NAME/MBE SUB NAME | 1 | MBE % AL/ACTUAL % ACHIEVED/ CONTRACT AMOUNT | AF | RICAN AMERICAN AMOUNT | | ASIAN | | HISPANIC |
| BBD Trucking | | | \$ | 22,000 | | | | |
| Armor Sealing | | | _ | | | | \$ | 17,290 |
| MSM Solutions | | | \$ | 433,425 | Φ. | 00.000 | | |
| RAM Fire Protection JM Polcurr | | | | | \$ | 96,000 | ¢ | 513,734 |
| R & R Glass | | | | | | | \$ \$ | 260,824 |
| Dekayo Corp | | | | | | | \$ | 82,575 |
| Security Fencing by Don Fizer | | | \$ | 14,500 | | | | |
| | | | | | | | | |
| | | | | | | | | |
| SUBTOTAL | | | \$ | 469,925 | \$ | 96,000 | \$ | 874,423 |
| HOMAN SQUARE RENTALS PHASE VI | | 24.0/29.0 | | | | | | |
| | \$ | 11,116,540 | | | | | | |
| I Builders Corp | | | | | | | \$ | 1,829,585 |
| Architectural Systems | | | | | | | \$ | 190,199 |
| DeKayo Corp | | | Φ. | 247.250 | | | \$ | 185,806 |
| Security Intervention Network Franks Masonry | | | \$ ¢ | 217,350 231,071 | | | | |
| E. King Construction | | | \$ \$ | 217,082 | | | | |
| Durango Painting | | | • | , | | | \$ | 208,915 |
| General Building Supply | | | | | | | \$ \$ | 39,073 |
| RT Materials | | | | | | | \$ | 110,229 |
| | | | | | | | | |
| | | | | | | | | |
| SUBTOTAL | | | \$ | 665,503 | \$ | - | \$ | 2,563,807 |
| SMITHFIELD PROPERTIES | | 24.0/26.5 | | | | | | |
| | \$ | 57,605,206 | | | | | | |
| Universal Asbestos | | | | | | | \$ | 35,000 |

| PROJECT NAME/MBE SUB NAME | MBE % GOAL/ACTUAL % ACHIEVED/ CONTRACT AMOUNT | AFI | RICAN AMERICAN AMOUNT | ASIAN | HISPANIC |
|---------------------------|-----------------------------------------------|-----|--------------------------|-----------------|------------------|
| Industria Inc | | | | \$ 1,005,708 | |
| Forming Concepts | | | | | \$ 800,000 |
| Extra Clean Inc | | | | | \$ 3,152,525 |
| Carlo Steel Inc | | | | | \$ 130,018 |
| Architectural Systems | | | | | \$ 5,949,269 |
| Virmac | | \$ | 1,770,922 | | |
| Agee International | | \$ | 327,928 | | |
| Eagle America | | | | | \$ 1,124,657 |
| Regal Builders | | | | | \$ 953,667 |
| SUBTOTAL | | \$ | 2,098,850 | \$ 1,005,708 | \$ 12,145,136 |
| MBE GRAND TOTAL | | \$ | 4,612,903 | \$ 1,101,708 | \$ 17,546,335 |

| WBE ETHNICITY | | | | | | | | |
|-----------------------------------------------------|----|-------------------------------------------------------|-----|--------------------------|---------|----------|----------------|----------------------------|
| PROJECT NAME/MBE SUB NAME WEST HUMBOLDT PARK | | WBE % DAL/ACTUAL % ACHIEVED/ CONTRACT AMOUNT 4.0/17.0 | AFI | RICAN AMERICAN AMOUNT | ASIAN | HISPANIC | WHIT | E/CAUCASIAN |
| W231 113W123221 17W11 | \$ | 3,583,754 | | | | | | |
| Edon Construction Superior One Electric | | | | | | | \$ \$ | 318,350 289,374 |
| SUBTOTAL | | | \$ | - | \$ - | \$ _ | \$ | 607,724 |
| VIENA BEEF RELOCATION | \$ | 4.0/5.1 5,343,000 | | | | | | |
| All tech Energy Abby Supply | | | | | | | \$ \$ | 121,984 148,085 |
| SUBTOTAL | | | \$ | - | \$ - | \$ - | \$ | 270,069 |
| SANGAMON TERRANCE SR. APTS | \$ | 4.0/5.3 4,957,071 | | | | | | |
| Mid America SteeL Garth Building Products | | , , | \$ | 15,850 | | | \$ | 100,544 |
| Cell crete Evergreen Supply Window Treatments | • | | Φ. | CA 70A | | | \$ \$ \$ | 37,000 19,800 25,000 |
| C & G | | | \$ | 64,794 | | | | |
| SUBTOTAL | | | \$ | 80,644 | \$ - | \$ - | \$ | 182,344 |
| HOMAN SQUARE RENTALS PHASE VI | \$ | 4.0/7.3 11,116,540 | | | | | | |
| Professional Associated | | , , , | | | | | \$ | 11,365 |

| WBE ETHNICITY | | | | | | | | |
|------------------------------------------|----------------------------------------|----------|-----------------------|---------|----|----------|---------|---------------|
| | WBE % GOAL/ACTUAL % ACHIEVED/ CONTRACT | AFF | RICAN AMERICAN | ACIAN | | LUODANIO | VA/I II | TE/04/1040/44 |
| PROJECT NAME/MBE SUB NAME | AMOUNT | | AMOUNT | ASIAN | | HISPANIC | WHI | TE/CAUCASIAN |
| Garth Building Products Star Crest Décor | | \$ \$ | 26,569 | | | | | |
| Every Bloomin Industrial | | Ф | 302,455 | | | | \$ | 21,186 |
| Flood Test | | | | | | | Ψ \$ | 33,430 |
| C & G Construction | | \$ | 154,926 | | | | Ψ | 00,400 |
| PJ Nagic Floors | | • | , , , | | | | \$ | 78,157 |
| Unique Casework | | \$ | 108,659 | | | | | |
| Alladin Landscape | | | | | \$ | 8,795 | | |
| Midco Electric Supply | | | | | | | \$ | 24,243 |
| CR Schmidt | | | | | | | \$ | 41,875 |
| SUBTOTAL | | \$ | 592,609 | \$ - | \$ | 8,795 | \$ | 210,256 |
| SMITHFIELD PROPERTIES | 4.0/4.2 | | | | | | | |
| | \$ 57,605,206 | | | | | | | |
| Andersen Equip Rental | | | | | | | \$ | 600,533 |
| Davis Mechanical | | | | | | | \$ | 53,618 |
| EE Bailey | | \$ | 455,082 | | | | | |
| Garth Building Supply | | \$ | 39,032 | | | | | |
| Kedmont Water Proofing | | · | , | | | | \$ | 7,354 |
| LB Hall | | \$ | 324,113 | | | | * | ,,,,,, |
| Luisa De Roo | | • | 52 ., 5 | | \$ | 501,045 | | |
| RW Collins | | | | | Ψ | 001,010 | \$ | 3,198 |
| RHL | | | | | | | \$ | 167,000 |
| Shelly Consruction | | | | | | | φ \$ | 261,749 |
| Silelly Construction | | | | | | | φ | 201,749 |
| SUBTOTAL | | \$ | 818,227 | \$ - | \$ | 501,045 | \$ | 1,093,451 |
| WBE GRAND TOTAL | | \$ | 1,491,480 | \$ - | \$ | 509,840 | \$ | 2,363,844 |
| | | | | | | | | Done F |



DEPARTMENT OF PLANNING AND DEVELOPMENT CITY OF CHICAGO

MEMORANDUM

To: The Honorable Pat Dowell

Chairman, Committee on the Budget and Government Operations

From: Maurice D. Cox

Commissioner

Department of Planning and Development

CC: Tiffany Sostrin

Mayor's Office of Intergovernmental Affairs

Date: November 12, 2019

Re: Request for Information from Annual Appropriation Committee Hearing

ID#: 54-12 Position

The attached information is in response to questions posed at our department's hearing on November 7, 2019 to discuss the proposed 2020 budget.

Alderman Martin asked for the location of the Accountant III position in the budget.

As requested, the Accountant III position was moved to the HOME Grant. Please refer to page 213 of the Grant Detail budget book. A copy of the page is attached.

As always, please let me know if you have any further questions.

054 - Department of Planning and Development 0W74 - HOME PROGRAM

1005 - DEPARTMENT OF PLANNING AND DEVELOPMENT 2819 - HOME INVESTMENT PARTNERSHIP

(0W74/1005/2819)

| | Appropriations | Recommendation |
|----------------------------------|---------------------------------|----------------|
| 0000 Personnel Services | | |
| 0005 | Salaries and Wages - on Payroll | \$97,919 |
| 0044 | Fringe Benefits | 43,081 |
| 0000 Personnel Services - Total* | | \$141,000 |
| Appropriation Total | | \$141,000 |

Positions and Salaries

| Position | No | Mayor's 2020 Recommendations Rate |
|------------------------------------|----|-----------------------------------------|
| 3819 - Home Investment Partnership | | |
| 0103 Accountant III | 1 | \$98,292 |
| Section Position Total | 1 | \$98,292 |
| Position Total | 1 | \$98,292 |
| Turnover | | (373) |
| Position Net Total | 1 | \$97,919 |

054 - Department of Planning and Development 0W74 - HOME PROGRAM

1005 - DEPARTMENT OF PLANNING AND DEVELOPMENT 2819 - HOME INVESTMENT PARTNERSHIP

(0W74/1005/2819)

| | Appropriations | Recommendation |
|----------------------------------|---------------------------------|----------------|
| 0000 Personnel Services | | |
| 0005 | Salaries and Wages - on Payroll | \$97,919 |
| 0044 | Fringe Benefits | 43,081 |
| 0000 Personnel Services - Total* | | \$141,000 |
| Appropriation Total | | \$141,000 |

Positions and Salaries

| Position | No | Mayor's 2020 Recommendations Rate |
|------------------------------------|----|-----------------------------------------|
| 3819 - Home Investment Partnership | | |
| 0103 Accountant III | 1 | \$98,292 |
| Section Position Total | 1 | \$98,292 |
| Position Total | 1 | \$98,292 |
| Turnover | | (373) |
| Position Net Total | 1 | \$97,919 |



DEPARTMENT OF PLANNING AND DEVELOPMENT CITY OF CHICAGO

MEMORANDUM

To: The Honorable Pat Dowell

Chairman, Committee on the Budget and Government Operations

From: Maurice D. Cox

Commissioner

Department of Planning and Development

CC: Tiffany Sostrin

Mayor's Office of Intergovernmental Affairs

Date: November 12, 2019

Re: Request for Information from Annual Appropriation Committee Hearing

ID#: 54-13 Contact

The attached information is in response to questions posed at our department's hearing on November 7, 2019 to discuss the proposed 2020 budget.

Alderman Martin asked for the contact information for the 47th Ward Planner.

Projects Administrator Michael Berkshire can be reached by phone at 312-744-0363 or email at Michael.Berkshire@cityofchicago.org.

As always, please let me know if you have any further questions.



DEPARTMENT OF PLANNING AND DEVELOPMENT CITY OF CHICAGO

MEMORANDUM

To: The Honorable Pat Dowell

Chairman, Committee on the Budget and Government Operations

From: Maurice D. Cox

Commissioner

Department of Planning and Development

CC: Tiffany Sostrin

Mayor's Office of Intergovernmental Affairs

Date: November 12, 2019

Re: Request for Information from Annual Appropriation Committee Hearing

ID#: 54-14 CSX

The attached information is in response to questions posed at our department's hearing on November 7, 2019 to discuss the proposed 2020 budget.

Alderman Lopez asked for current or existing neighborhood agreements similar to CSX agreement.

Attached please find a copy of the executed Neighborhood Investment Fund Agreement with Norfolk Southern Railway Company dated November 25, 2013.

As always, please let me know if you have any further questions.

NEIGHBORHOOD INVESTMENT FUND AGREEMENT

This NEIGHBORHOOD INVESTMENT FUND AGREEMENT ("Agreement") is made on or as of the day of November, 2013 (the "Effective Date"), by and between the CITY OF CHICAGO, an Illinois municipal corporation and home rule unit of local government ("City"), acting by and through its Department of Housing and Economic Development (together with any successor department thereto, "DHED"), having its principal offices at City Hall, Room 1000, 121 North LaSalle Street, Chicago, Illinois 60602 and NORFOLK SOUTHERN RAILWAY COMPANY, a Virginia corporation ("Developer"), whose offices are located at 1200 Peachtree Street, N.E., 12th Floor, Atlanta, GA 30309.

RECITALS

WHEREAS, Developer intends to develop, in phases, on certain land to be acquired from the City and certain land owned or to be acquired by Developer, all in the area generally bounded by Garfield Boulevard on the north, West 60th Place on the south, South Wallace Street on the west, and South Shields Avenue on the east, as depicted on Exhibit A attached hereto (the "Project Area"), an expansion to Developer's existing 47th Street Intermodal Railroad Facility, as more fully described on Exhibit B attached hereto (the "Project"); and

WHEREAS, Developer has offered to contribute to the City the sum of Three Million Dollars (\$3,000,000) for the sole purposes of (1) retrofitting the twelve (12) forklifts and side loaders currently operating on the Project site (approximately \$1,000,000), (2) funding additional public (or private subject to City Council approval) environmental projects and improvements in the vicinity of the Project (approximately \$1,000,000), and (3) funding public (or private subject to City Council approval) economic development initiatives, including job readiness and job training programs (approximately \$1,000,000); and

WHEREAS, with respect to expenditures approved under (2) and (3) above, the City shall consult with community representatives (including, without limitation, any advisory committee formed to review or monitor expenditures under this Agreement) to determine the best use of funds dedicated to environmental improvements and economic development.

NOW, THEREFORE, in consideration of the mutual covenants and agreements contained herein, and for other good and valuable consideration, the receipt and sufficiency of which are hereby acknowledged, the parties agree as follows:

SECTION 1. INCORPORATION OF RECITALS.

The foregoing recitals constitute an integral part of this Agreement and are incorporated herein by this reference with the same force and effect as if set forth herein as agreements of the parties.

SECTION 2. DEVELOPER'S PAYMENTS TO THE CITY.

Developer's Three Million Dollar (\$3,000,000) contribution to the City shall be paid to the City as follows:

- 1. Two Million Dollars (\$2,000,000) upon the City's conveyance of at least ninety-seven (97) lots within the Project Area; and
- 2. Two Hundred Fifty Thousand Dollars (\$250,000) at least five (5) days in advance of the Developer's first recording of a street or alley vacation ordinance and associated plat of vacation, for any street or alley within the Project Area that is depicted in Exhibit D attached hereto.
- 3. Two Hundred Fifty Thousand Dollars (\$250,000) at least five (5) days in advance of the Developer's first recording of a street or alley vacation ordinance and associated plat of vacation, for any street or alley within the Project Area that is depicted in Exhibit D-1 attached hereto.
- 4. Two Hundred Fifty Thousand Dollars (\$250,000) at least five (5) days in advance of the Developer's first recording of a street or alley vacation ordinance and associated plat of vacation, for any street or alley within the Project Area that is depicted in Exhibit D-2 attached hereto.
- 5. Two Hundred Fifty Thousand Dollars (\$250,000) at least five (5) days in advance of the Developer's first recording of a street or alley vacation ordinance and associated plat of vacation, for any street or alley within the Project Area that is depicted in Exhibit D-3 attached hereto.

Subject to the Developer's making payments to the City in accordance with Section 2 of this Agreement, the Developer shall not be required to make any payments under the Commercial Vacation Program for the City's vacation of the streets and alleys described in Exhibits D through D-3 hereof, other than the payment of application fees and recording costs.

SECTION 3. ADDITIONAL OBLIGATIONS OF THE DEVELOPER.

The Developer covenants that it shall:

- 1. Developer shall retrofit its twelve (12) forklifts and side loaders currently operating at the 47th Street Intermodal Railroad Facility by replacing existing diesel engines with Tier 4 diesel engines and/or natural gas or other engines that meet or exceed Tier 4 emissions standards ("Qualifying Engines"). Developer shall begin the retrofitting process, such as ordering engines, within three (3) months after the closing on the purchase of City lots in accordance with Section 2, subsection 1 above, and shall complete the retrofits within 36 months after commencing the work. The City (or an escrow agent selected by the City) shall disburse the funds to the Developer upon receipt of evidence of expenditures.
- 2. At such time as intermodal operations commence on any of the properties within the Project Area, Developer shall use its best efforts to insure that any new lift equipment to be acquired for its 47th Street intermodal operations will contain Qualifying Engines.
- 3. Developer shall require its contractor to replace or upgrade 36 of its 38 hostlers with Qualifying Engines by the end of 2018 at Developer's or its contractor's sole expense.

- 4. Developer shall continue to work with the local aldermen to alert her/him of potential hiring opportunities and conduct within the city limits of the City at least two (2) job fairs per calendar year.
- 5. In acquiring properties within the Project Area, Developer shall use condemnation against owner-occupants only when negotiations to reach an amicable settlement have broken down. Such residents shall be treated fairly, and shall be offered relocation benefits in accord with the Uniform Relocation Act, as required by law. With respect to such condemnation proceedings, the City agrees to provide statements of support for the Project and testimony in court as to the public benefits that the Project is expected to generate.
- 6. Developer shall provide regular maintenance of its property, including its retaining walls, along Garfield Boulevard, from South Princeton Avenue to South Normal Avenue, including prompt graffiti removal.
- 7. Developer shall convey its interest in the 58th/59th Street Englewood line to the City in exchange for City land or other consideration of approximately equivalent value (to be determined) for a future nature and recreational resource for the community (e.g., linear park and bike trail).

SECTION 4. OBLIGATIONS OF THE CITY.

The City covenants that beginning on the Effective Date and ending December 31, 2022:

- 1. To facilitate industrial development opportunities, DHED shall use its best efforts to use rezoning, possible property acquisitions, the expansion of TIF Districts, and other tools at its disposal to encourage industrial development opportunities (e.g., warehousing, distribution, & light manufacturing) within the area between the Property and the Dan Ryan Expressway to the east, as depicted on Exhibit C attached hereto (such area, the "Greater Project Area"). Developer acknowledges and agrees that the City has not committed to and is not obligated to provide any funding, TIF or otherwise, for any Developer expenses, including, but not limited to, Developer's expenses relating to changes in the grade of its facilities (e.g., new bridges).
- 2. The City commits to closing and vacating the streets as indicated on the plans attached hereto as Exhibits D, D-1, D-2 and D-3. Streets and alleys shall be closed at such point as they are no longer needed to support occupied residences, or when reasonably equivalent alternate access remains available. The lands thus vacated shall be conveyed at no cost to Developer. The cost of any required utility relocations shall be borne by Developer. No ordinance authorizing a street or alley vacation shall be recorded until Developer has acquired the lands on either side of the applicable street or alley segment to be vacated. DHED agrees to work cooperatively with Developer on all street vacations, including using its best efforts to expedite utility coordination and ultimate closure.
- 3. The City shall work with Developer on issues related to City foreclosure of certain demolition liens and with potential tax sales within the Project Area, with the goal of facilitating the conveyance of affected properties to Developer.
- 4. The City shall work cooperatively with Developer regarding landscaping plan reviews, traffic studies, stormwater plans, drainage plans, underground utility studies, and other reviews related to the Project, with the objective of expediting the process wherever possible. In as

much as development of the Project is to occur in stages, it is expressly understood that the City shall waive landscaping requirements for incremental stages of development along streets that are ultimately to be vacated. Notwithstanding the above, if the development of the Project is Interstate Commerce Commission Transportation Act of 1995, P.L. 104-88, exempt, Developer is not subject to the landscaping requirements of the City.

- 5. To the extent required, the City shall support the erection of bridge structures crossing Garfield Blvd. and 59th Street at proceedings before the Illinois Commerce Commission. The proposed crossings may also require changes in grade of the roadways passing beneath. The Garfield Blvd. crossing(s) each may consist of two bridges spanning the travel lanes and earthen embankment over the median. The City approval of any such changes shall not be unreasonably withheld.
- 6. The City shall continue to support CREATE Program and its component projects, including Grand Crossing Project P4, per the Final Feasibility Plan as amended. For purposes of this Agreement, any reference to the City's obligation to "support", specifically excludes financial support. The City will also duly consider support of any future efforts by Developer to pursue public funding in order to cover a portion of the total construction costs of phased expansion segments which will become part of the 47th Street Intermodal Facility, as well as the incorporation of new technologies and equipment at the facility.
- 7. The City acknowledges that as of the Effective Date the Interstate Commerce Commission Termination Act preempts local zoning authority in the Project Area provided that: (i) the Project Area is used for the construction, acquisition, operation, abandonment or discontinuance of Developer's intermodal facility (the "Activities"), (ii) Developer uses such facility solely for the interstate transportation of passengers or property, and (iii) the Surface Transportation Board has exclusive jurisdiction over the Activities.
- 8. To the extent that public hearings or meetings may be required in conjunction with property acquisitions, DHED shall work with Developer in facilitating any public statements or news releases, and shall be supportive of the Project.
- 9. The City shall work cooperatively with the Developer regarding the Developer's proposals relating to the development of tractor-trailer access to and from the Project Area in the vicinity of 59th & Parnell Streets.

SECTION 4. DEFAULT.

If Developer fails to timely make a payment in accordance with Section 2 above or fails to comply with its other obligations as set forth in Section 3 above, and if such default is not cured within ninety (90) days of written notice from the City to Developer, the City may terminate this Agreement, and exercise any and all remedies available to it at law or in equity.

SECTION 5. CONFLICT OF INTEREST; CITY'S REPRESENTATIVES NOT INDIVIDUALLY LIABLE.

Developer represents and warrants that no agent, official or employee of the City shall have any personal interest, direct or indirect, in Developer, this Agreement, the Property or the Project, nor shall any such agent, official or employee participate in any decision relating to this Agreement which affects his or her personal interests or the interests of any corporation,

partnership, association or other entity in which he or she is directly or indirectly interested. No agent, official or employee of the City shall be personally liable to Developer or any successor in interest in the event of any default or breach by the City or for any amount which may become due to Developer or successor or with respect to any commitment or obligation of the City under the terms of this Agreement.

SECTION 6. INDEMNIFICATION.

Developer agrees to indemnify, defend and hold the City harmless from and against any Losses suffered or incurred by the City arising from or in connection with: (a) the failure of Developer to perform its obligations under this Agreement; (b) any misrepresentation or omission made by Developer or any Developer agent; and (c) the failure of Developer to redress any misrepresentations or omissions in this Agreement or any other agreement relating hereto. This indemnification shall survive any termination of this Agreement (regardless of the reason for such termination).

SECTION 7. REPRESENTATIONS AND WARRANTIES.

- 7.1 Representations and Warranties of Developer. To induce the City to execute this Agreement and perform its obligations hereunder, Developer represents, warrants and covenants to the City that as of the Effective Date and as of the Closing Date the following shall be true, accurate and complete in all respects:
 - (a) Developer is a Virginia corporation, validly existing and in good standing under the laws of the State of Virginia and the State of Illinois, with full power and authority to acquire, own and redevelop the Property, and the persons signing this Agreement on behalf of Developer have the authority to do so.
 - (b) All certifications and statements contained in the Economic Disclosure Statements submitted to the City by Developer (and any legal entity holding an interest in Developer) are true, accurate and complete.
 - (c) Developer's execution, delivery and performance of this Agreement and all instruments and agreements contemplated hereby will not, upon the giving of notice or lapse of time, or both, result in a breach or violation of, or constitute a default under, any other agreement to which Developer, or any party affiliated with Developer, is a party or by which Developer or the Property is bound.
 - (d) No action, litigation, investigation or proceeding of any kind is pending or anticipated to be filed against Developer, or any party affiliated with Developer, by or before any court, governmental commission, board, bureau or any other administrative agency, and Developer knows of no facts which could give rise to any such action, litigation, investigation or proceeding, which could: (i) affect the ability of Developer to perform its obligations hereunder; or (ii) materially affect the operation or financial condition of Developer.
 - (e) Developer is now and for the term of the Agreement shall remain solvent and able to pay its debts as they mature.

- (f) Developer is not in default with respect to any indenture, loan agreement, mortgage, note or any other agreement or instrument related to the borrowing of money to which Developer is a party or by which Developer is bound.
- 7.2 <u>Representations and Warranties of the City</u>. To induce Developer to execute this Agreement and perform its obligations hereunder, the City hereby represents and warrants to Developer that the City has authority under its home rule powers to execute and deliver this Agreement and perform the terms and obligations contained herein.
- 7.3 <u>Survival of Representations and Warranties</u>. Each of the parties agrees that all warranties, representations, covenants and agreements contained in this <u>Section 7</u> and elsewhere in this Agreement are true, accurate and complete as of the Effective Date and shall survive the Effective Date and be in effect throughout the term of the Agreement.

SECTION 8. NOTICES.

Any notice, demand or communication required or permitted to be given hereunder shall be given in writing at the addresses set forth below by any of the following means: (a) personal service; (b) facsimile; (c) overnight courier; or (d) registered or certified first class mail, postage prepaid, return receipt requested:

If to the City:

City of Chicago

Department of Housing and Economic

Development

121 North LaSalle Street, Room 1000

Chicago, Illinois 60602 Attn: Commissioner

With a copy to:

City of Chicago Department of Law

121 North LaSalle Street, Room 600

Chicago, Illinois 60602

Attn: Real Estate and Land Use Division

If to Developer:

Norfolk Southern Railway Company

1200 Peachtree Street, N.E.

12th Floor

Atlanta, GA 30309 Attn: Linda V. Hill

With a copy to:

Thomas J. Murphy PC 111 W Washington St.

Suite 1920

Chicago, IL 60602-2719

Any notice, demand or communication given pursuant to either clause (a) or (b) hereof shall be deemed received upon such personal service or upon confirmed transmission by facsimile, respectively, provided that such facsimile transmission is confirmed as having occurred prior to 5:00 p.m. on a business day. If such transmission occurred after 5:00 p.m. on a business day or on a non-business day, it shall be deemed to have been given on the next business day. Any

notice, demand or communication given pursuant to clause (c) shall be deemed received on the business day immediately following deposit with the overnight courier. Any notice, demand or communication sent pursuant to clause (d) shall be deemed received three (3) business days after mailing. The parties, by notice given hereunder, may designate any further or different addresses to which subsequent notices, demands or communications shall be given. The refusal to accept delivery by any party or the inability to deliver any communication because of a changed address of which no notice has been given in accordance with this <u>Section 8</u> shall constitute delivery.

SECTION 9. BUSINESS RELATIONSHIPS.

Developer acknowledges (a) receipt of a copy of Section 2-156-030 (b) of the Municipal Code of Chicago, (b) that it has read such provision and understands that pursuant to such Section 2-156-030 (b) it is illegal for any elected official of the City, or any person acting at the direction of such official, to contact, either orally or in writing, any other City official or employee with respect to any matter involving any person with whom the elected City official or employee has a "Business Relationship" (as defined in Section 2-156-080 of the Municipal Code of Chicago), or to participate in any discussion in any City Council committee hearing or in any City Council meeting or to vote on any matter involving the person with whom an elected official has a Business Relationship, and (c) notwithstanding anything to the contrary contained in this Agreement, that a violation of Section 2-156-030 (b) by an elected official, or any person acting at the direction of such official, with respect to any transaction contemplated by this Agreement shall be grounds for termination of this Agreement and the transactions contemplated hereby. Developer hereby represents and warrants that no violation of Section 2-156-030 (b) has occurred with respect to this Agreement or the transactions contemplated hereby.

SECTION 10. PATRIOT ACT CERTIFICATION.

Developer represents and warrants that neither Developer nor any Affiliate (as hereafter defined) thereof is listed on any of the following lists maintained by the Office of Foreign Assets Control of the U.S. Department of the Treasury, the Bureau of Industry and Security of the U.S. Department of Commerce or their successors, or on any other list of persons or entities with which the City may not do business under any applicable Laws: the Specially Designated Nationals List, the Denied Persons List, the Unverified List, the Entity List and the Debarred List. For purposes of this Section 10 only, an "Affiliate" shall be deemed to be a person or entity that, directly or indirectly, through one or more intermediaries, controls, is controlled by or is under common control with Developer, and a person or entity shall be deemed to be controlled by another person or entity, if controlled in any manner whatsoever that results in control in fact by that other person or entity (or that other person or entity and any persons or entities with whom that other person or entity is acting jointly or in concert), whether directly or indirectly and whether through share ownership, a trust, a contract or otherwise.

SECTION 11. PROHIBITION ON CERTAIN CONTRIBUTIONS PURSUANT TO MAYORAL EXECUTIVE ORDER NO. 2011-4.

Developer agrees that Developer, any person or entity who directly or indirectly has an ownership or beneficial interest in Developer of more than 7.5 percent ("Owners"), spouses and domestic partners of such Owners, Developer's contractors (i.e., any person or entity in direct contractual privity with Developer regarding the subject matter of this Agreement) ("Contractors"), any person or entity who directly or indirectly has an ownership or beneficial

interest in any Contractor of more than 7.5 percent ("<u>Sub-owners</u>") and spouses and domestic partners of such Sub-owners (Developer and all the other preceding classes of persons and entities are together the "<u>Identified Parties</u>"), shall not make a contribution of any amount to the Mayor of the City of Chicago (the "<u>Mayor</u>") or to his political fundraising committee (a) after execution of this Agreement by Developer, (b) while this Agreement or any Other Contract (as hereinafter defined) is executory, (c) during the term of this Agreement or any Other Contract, or (d) during any period while an extension of this Agreement or any Other Contract is being sought or negotiated. This provision shall not apply to contributions made prior to May 16, 2011, the effective date of Executive Order 2011-4.

Developer represents and warrants that from the later of (a) May 16, 2011, or (b) the date the City approached Developer, or the date Developer approached the City, as applicable, regarding the formulation of this Agreement, no Identified Parties have made a contribution of any amount to the Mayor or to his political fundraising committee.

Developer agrees that it shall not: (a) coerce, compel or intimidate its employees to make a contribution of any amount to the Mayor or to the Mayor's political fundraising committee; (b) reimburse its employees for a contribution of any amount made to the Mayor or to the Mayor's political fundraising committee; or (c) bundle or solicit others to bundle contributions to the Mayor or to his political fundraising committee.

Developer agrees that the Identified Parties must not engage in any conduct whatsoever designed to intentionally violate this provision or Mayoral Executive Order No. 2011-4 or to entice, direct or solicit others to intentionally violate this provision or Mayoral Executive Order No. 2011-4.

Notwithstanding anything to the contrary contained herein, Developer agrees that a violation of, non-compliance with, misrepresentation with respect to, or breach of any covenant or warranty under this <u>Section 11</u> or violation of Mayoral Executive Order No. 2011-4 constitutes a breach and default under this Agreement, and under any Other Contract for which no opportunity to cure will be granted, unless the City, in its sole discretion, elects to grant such an opportunity to cure. Such breach and default entitles the City to all remedies (including, without limitation, termination for default) under this Agreement, and under any Other Contract, at law and in equity. This provision amends any Other Contract and supersedes any inconsistent provision contained therein.

If Developer intentionally violates this provision or Mayoral Executive Order No. 2011-4 prior to the Closing, the City may elect to decline to close the transaction contemplated by this Agreement.

For purposes of this provision:

- (a) "Bundle" means to collect contributions from more than one source, which contributions are then delivered by one person to the Mayor or to his political fundraising committee.
- (b) "Other Contract" means any other agreement with the City to which Developer is a party that is (i) formed under the authority of Chapter 2-92 of the Municipal Code of Chicago; (ii) entered into for the purchase or lease of real or personal property; or (iii)

for materials, supplies, equipment or services which are approved or authorized by the City Council.

- (c) "Contribution" means a "political contribution" as defined in Chapter 2-156 of the Municipal Code of Chicago, as amended.
- (d) Individuals are "domestic partners" if they satisfy the following criteria:
 - a. they are each other's sole domestic partner, responsible for each other's common welfare; and
 - b. neither party is married; and
 - c. the partners are not related by blood closer than would bar marriage in the State of Illinois; and
 - d. each partner is at least 18 years of age, and the partners are the same sex, and the partners reside at the same residence; and
 - e. two of the following four conditions exist for the partners:
 - 1. The partners have been residing together for at least 12 months.
 - 2. The partners have common or joint ownership of a residence.
 - 3. The partners have at least two of the following arrangements:
 - (A) joint ownership of a motor vehicle;
 - (B) joint credit account;
 - (C) a joint checking account;
 - (D) a lease for a residence identifying both domestic partners as tenants.
 - 4. Each partner identifies the other partner as a primary beneficiary in a will.
- (e) "Political fundraising committee" means a "political fundraising committee" as defined in Chapter 2-156 of the Municipal Code of Chicago, as amended.

SECTION 12. MISCELLANEOUS.

The following general provisions govern this Agreement:

- 12.1 <u>Counterparts</u>. This Agreement may be executed in any number of counterparts, each of which shall be deemed an original and all of which, taken together, shall constitute a single, integrated instrument.
- 12.2 <u>Cumulative Remedies</u>. The remedies of any party hereunder are cumulative and the exercise of any one or more of such remedies shall not be construed as a waiver of any

other remedy herein conferred upon such party or hereafter existing at law or in equity, unless specifically so provided herein.

- 12.3 <u>Date for Performance</u>. If the final date of any time period set forth herein falls on a Saturday, Sunday or legal holiday under the laws of Illinois or the United States of America, then such time period shall be automatically extended to the next business day.
- 12.4 <u>Entire Agreement; Modification.</u> This Agreement constitutes the entire agreement between the parties with respect to the subject matter hereof and supersedes any prior agreements, negotiations and discussions. This Agreement may not be modified or amended in any manner without the prior written consent of the parties hereto. No term of this Agreement may be waived or discharged orally or by any course of dealing, but only by an instrument in writing signed by the party benefitted by such term.
- 12.5 <u>Exhibits</u>. All exhibits referred to herein and attached hereto shall be deemed part of this Agreement.
- 12.6 <u>Force Majeure</u>. Neither the City nor Developer shall be considered in breach of its obligations under this Agreement in the event of a delay due to unforeseeable events or conditions beyond the reasonable control of the party affected which in fact interferes with the ability of such party to discharge its obligations hereunder, including, without limitation, fires, floods, strikes, shortages of material and unusually severe weather or delays of subcontractors due to such causes. The time for the performance of the obligations shall be extended only for the period of the delay and only if the party relying on this section requests an extension in writing within twenty (20) days after the beginning of any such delay.
- 12.7 <u>Governing Law</u>. This Agreement shall be governed by and construed in accordance with the laws of the State of Illinois, without regard to choice of laws.
- 12.8 <u>Headings</u>. The headings of the various sections and subsections of this Agreement have been inserted for convenience of reference only and shall not in any manner be construed as modifying, amending or affecting in any way the express terms and provisions hereof.
- 12.9 <u>No Merger</u>. The terms of this Agreement shall not be merged with the Deed, and the delivery of the Deed shall not be deemed to affect or impair the terms of this Agreement.
- 12.10 No Waiver. No waiver by the City with respect to any specific default by Developer shall be deemed to be a waiver of the rights of the City with respect to any other defaults of Developer, nor shall any forbearance by the City to seek a remedy for any breach or default be deemed a waiver of its rights and remedies with respect to such breach or default, nor shall the City be deemed to have waived any of its rights and remedies unless such waiver is in writing.
- 12.11 <u>Severability</u>. If any term of this Agreement or any application thereof is held invalid or unenforceable, the remainder of this Agreement shall be construed as if such invalid part were never included herein and this Agreement shall be and remain valid and enforceable to the fullest extent permitted by law.

12.12 <u>Successors and Assigns</u>. Except as otherwise provided in this Agreement, the terms and conditions of this Agreement shall apply to and bind the successors and assigns of the parties.

SECTION 13. FAILURE TO MAINTAIN ELIGIBILITY TO DO BUSINESS WITH THE CITY.

Failure by Developer or any controlling person (as defined in Section 1-23-010 of the Municipal Code of Chicago) thereof to maintain eligibility to do business with the City of Chicago as required by Section 1-23-030 of the Municipal Code of Chicago shall be grounds for termination of the Agreement and the transactions contemplated thereby. Developer shall at all times comply with Section 2-154-020 of the Municipal Code of Chicago.

SECTION 14. INSPECTOR GENERAL AND LEGISLATIVE INSPECTOR GENERAL.

It is the duty of every officer, employee, department, agency, contractor, subcontractor, developer and licensee of the City, and every applicant for certification of eligibility for a City contract or program, to cooperate with the City's Legislative Inspector General and with the City's Inspector General in any investigation or hearing undertaken pursuant to Chapters 2-55 and 2-56, respectively, of the Municipal Code of Chicago. Developer understands and will abide by all provisions of Chapters 2-55 and 2-56 of the Municipal Code of Chicago.

SECTION 15. SHAKMAN.

- 15.1 The City is subject to the May 31, 2007 Order entitled "Agreed Settlement Order and Accord" (the "Shakman Accord") and the August 16, 2007 "City of Chicago Hiring Plan" (the "City Hiring Plan") entered in Shakman v. Democratic Organization of Cook County, Case No 69 C 2145 (United States District Court for the Northern District of Illinois). Among other things, the Shakman Accord and the City Hiring Plan prohibit the City from hiring persons as governmental employees in non-exempt positions on the basis of political reasons or factors.
- 15.2 Developer is aware that City policy prohibits City employees from directing any individual to apply for a position with Developer, either as an employee or as a subcontractor, and from directing Developer to hire an individual as an employee or as a subcontractor. Accordingly, Developer must follow its own hiring and contracting procedures, without being influenced by City employees. Any and all personnel provided by Developer under this Agreement are employees or subcontractors of Developer, not employees of the City of Chicago. This Agreement is not intended to and does not constitute, create, give rise to, or otherwise recognize an employer-employee relationship of any kind between the City and any personnel provided by Developer.
- 15.3 Developer will not condition, base, or knowingly prejudice or affect any term or aspect to the employment of any personnel provided under this Agreement, or offer employment to any individual to provide services under this Agreement, based upon or because of any political reason or factor, including, without limitation, any individual's political affiliation, membership in a political organization or party, political support or activity, political financial contributions, promises of such political support, activity or financial contributions, or such individual's political sponsorship or recommendation. For purposes of this Agreement, a political organization or party is an identifiable group or entity that has as its primary purpose the support of or opposition to candidates for elected public office. Individual political activities are

the activities of individual persons in support of or in opposition to political organizations or parties or candidates for elected public office.

15.4 In the event of any communication to Developer by a City employee or City official in violation of <u>Section 15.2</u> above, or advocating a violation of <u>Section 15.3</u> above, Developer will, as soon as is reasonably practicable, report such communication to the Hiring Oversight Section of the City's Office of the Inspector General ("<u>IGO Hiring Oversight</u>"), and also to the head of the relevant City Department utilizing services provided under this Agreement. Developer will also cooperate with any inquiries by IGO Hiring Oversight or the *Shakman* Monitor's Office related to the contract.

(Signature Page Follows)

IN WITNESS WHEREOF, the parties have caused this Agreement to be executed on or as of the date first above written.

| CITY OF CHICAGO, an Illinois municipal corporation |
|------------------------------------------------------------------------------------------|
| By: Andrew J. Mooney Commissioner of the Department of Housing and Economic Development |
| NORFOLK SOUTHERN RAILWAY COMPANY, a Virginia corporation |
| By: F. Blair Wimbush Vice President Real Estate & Corporate Sustainability Officer |

IN WITNESS WHEREOF, the parties have caused this Agreement to be executed on or as of the date first above written.

| CITY OF CHICAGO, an Illinois municipal corporation |
|--------------------------------------------------------------------|
| By: Andrew J. Mooney Commissioner of the Department of Housing and |
| NORFOLK SOUTHERN RAILWAY COMPANY, a |
| Virginia corporation By: By: |
| F. Blair Wimbush Vice President Real Estate & Corporate |
| Sustainability Officer |

| STATE OF ILLINOIS |)) SS. |
|-----------------------------------------------------------------------------------------------------------------------------------------------------------------------------------|---------------------------------------------------------------------------------------------------------------------------------------------------------------------------------------------------------------------------------------------------------------------------------------------------------------------------------------------------------------------------------------------------------------------------------------------------------------------------------------------------------------------------|
| COUNTY OF COOK |) 55. |
| hereby certify that Andrew Economic Development of t known to me to be the sam appeared before me this day said Commissioner, he sign given by the City of Chicago | Notary Public in and for said County, in the State aforesaid, do J. Mooney, Commissioner of the Department of Housing and the City of Chicago, an Illinois municipal corporation, personally be person whose name is subscribed to the foregoing instrument, in person and, being first duly sworn by me, acknowledged that, as led and delivered the foregoing instrument pursuant to authority as his free and voluntary act and as the free and voluntary act and ration, for the uses and purposes therein set forth. |
| GIVEN under my nota | arial seal this day of November, 2013. |
| OFFICIAL SEAL PATRICIA SULEWSKI NOTARY PUBLIC - STATE OF ILLINOIS MY COMMISSION EXPIRES:05/07/14 | Patricia Sulewskii NOTARY PUBLIC |
| STATE OF GEORGIA |)) SS. |
| COUNTY OF FULTON | j . |
| hereby certify that F. Blair W Officer of Norfolk Southern R to me to be the same person before me this day in person and delivered the foregoing | Notary Public in and for said County, in the State aforesaid, do limbush, the Vice President Real Estate & Corporate Sustainability ailway Company, a Virginia for-profit corporation, personally known whose name is subscribed to the foregoing instrument, appeared and, being first duly sworn by me, acknowledged that he signed instrument pursuant to authority given by said corporation, as his as the free and voluntary act and deed of said corporation, for the et forth. |
| GIVEN under my nota | arial seal this day of November, 2013. |
| | |
| | NOTARY PUBLIC |

| STATE OF ILLINOIS |) |
|-------------------|-------|
| |) SS. |
| COUNTY OF COOK |) |

I, the undersigned, a Notary Public in and for said County, in the State aforesaid, do hereby certify that Andrew J. Mooney, Commissioner of the Department of Housing and Economic Development of the City of Chicago, an Illinois municipal corporation, personally known to me to be the same person whose name is subscribed to the foregoing instrument, appeared before me this day in person and, being first duly sworn by me, acknowledged that, as said Commissioner, he signed and delivered the foregoing instrument pursuant to authority given by the City of Chicago as his free and voluntary act and as the free and voluntary act and deed of said municipal corporation, for the uses and purposes therein set forth.

GIVEN under my notarial seal this ____ day of November, 2013.

NOTARY PUBLIC

| Virginia | | |
|------------------|---|-----|
| STATE OF GEORGIA |) | 00 |
| COUNTY OF FULTON |) | SS. |

I, the undersigned, a Notary Public in and for said County, in the State aforesaid, do hereby certify that F. Blair Wimbush, the Vice President Real Estate & Corporate Sustainability Officer of Norfolk Southern Railway Company, a Virginia for-profit corporation, personally known to me to be the same person whose name is subscribed to the foregoing instrument, appeared before me this day in person and, being first duly sworn by me, acknowledged that he signed and delivered the foregoing instrument pursuant to authority given by said corporation, as his free and voluntary act and as the free and voluntary act and deed of said corporation, for the uses and purposes therein set forth.

GIVEN under my notarial seal this day of November, 2013.

NOTARY PUBLIC

They Commission expires Jule 30,2017

EXHIBIT A to Neighborhood Investment Fund Agreement

DEPICTION OF PROJECT AREA

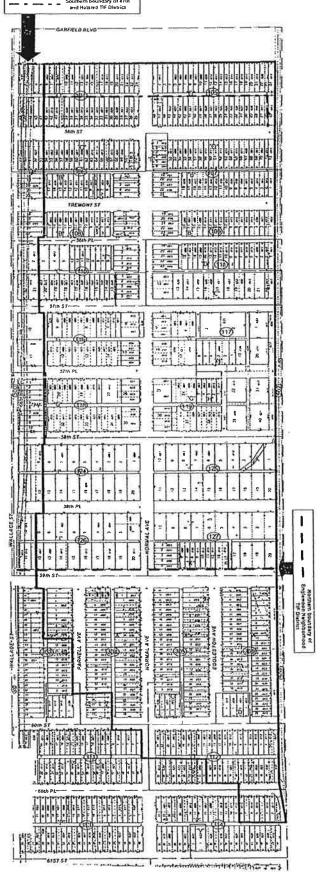


EXHIBIT B to Neighborhood Investment Fund Agreement

PROJECT

(sub) Exhibit B to Neighborhood Investment Fund Agreement

Project

The Developer will utilize the Property for an expansion to its existing intermodal facility and for other related railroad facilities. The Project will occupy approximately 84 acres between W. Garfield Blvd. and W. 60th Street and will include: the demolition of acquired structures, construction of trailer and container parking lots, addition of tracks and related appurtenances, construction of new and rehabilitation of existing street overpasses, construction of buildings and a truck entrance/exit. It is anticipated that the Project will take approximately 10 years to complete.

The First Phase consists generally of grading, paving, and other work to build approximately 330 trailer and container parking spots linked to Developer's existing intermodal facility via an existing bridge over W. Garfield Blvd. The First Phase also includes the construction of a new connection track between the Developer's main tracks and a Developer track located adjacent to the METRA main tracks by using an existing rail bridge over S. Normal Blvd., and the construction of a new wye track leading between the new connection track and Developer's main tracks.

Phase 2 of the Project consist generally of grading, paving, and other work necessary to build additional trailer and container parking spots between W. Garfield Blvd. and W. 59th Street.

Phase 3 of the Project consists generally of a further parking expansion (to the south and east of the Phase 2 parking area), the construction of new loading and unloading tracks south of W. Garfield Blvd., the installation of a supplemental intermodal facility truck entrance / exit off of W. 59th Street, and the construction of new track and road bridges over W. Garfield Blvd. and W. 59th Street. The relocation of the connection track and wye track built in the First Phase may also be necessary.

The design plans for Phases 2 and 3 are in a conceptual stage, and are subject to revision based on commercial needs, funding availability, and engineering considerations.

EXHIBIT C to Neighborhood Investment Fund Agreement <u>DEPICTION OF GREATER PROJECT AREA</u>

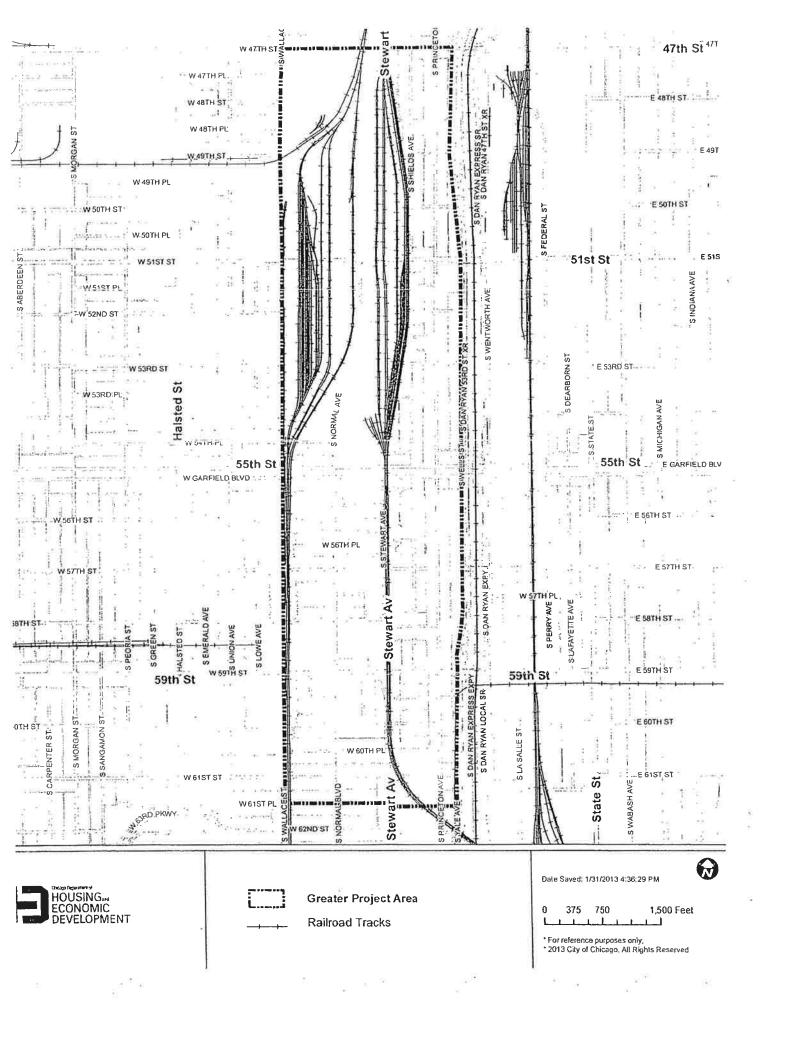
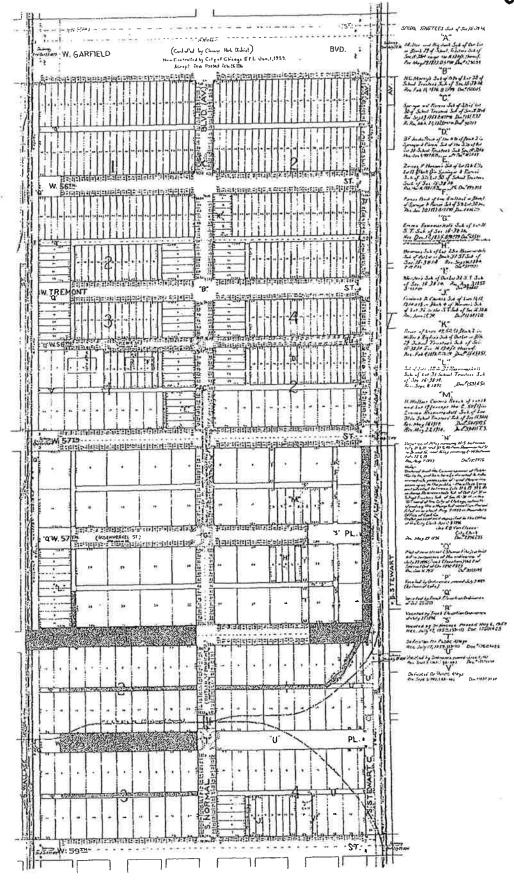


EXHIBIT D to Neighborhood Investment Fund Agreement SECTION 2.2. - STREETS AND ALLEYS TO BE VACATED



own of Loke / Paga 65

EXHIBIT D-1 to Neighborhood Investment Fund Agreement

SECTION 2.3 - STREETS AND ALLEYS TO BE VACATED

Now Controlled by City of Chicago Eff. ston 1,1959.
Account the Rossed Fabilities

W. GARFIELD

STOOK TROTECS SLO of Section 4 Marie Co de of Selo 10 to

An

An

Marie Maller and Marient Selection Select

Marie Marie Tyl Select Selection Select

Select Marie and Property Select

Mary 2011) 85 25 Select

Mary 2011 85 Select

Mary 2011

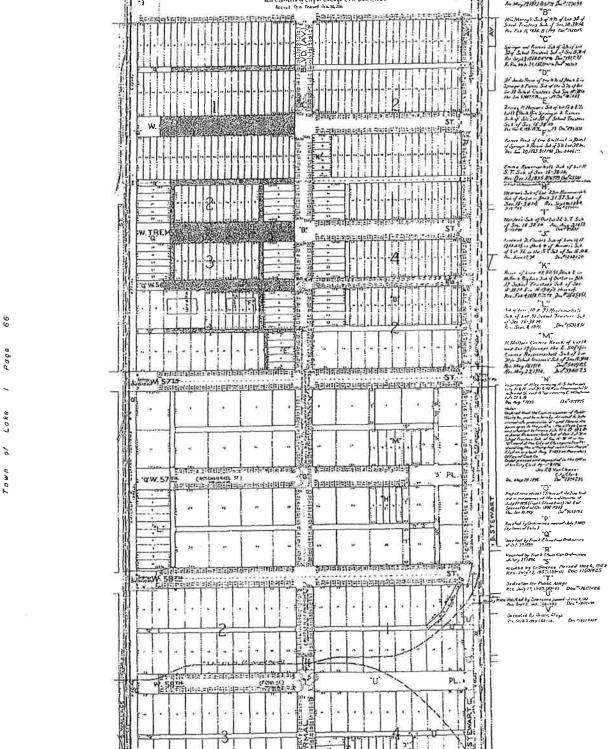


EXHIBIT D-2 to Neighborhood Investment Fund Agreement STREETS AND ALLEYS TO BE VACATED

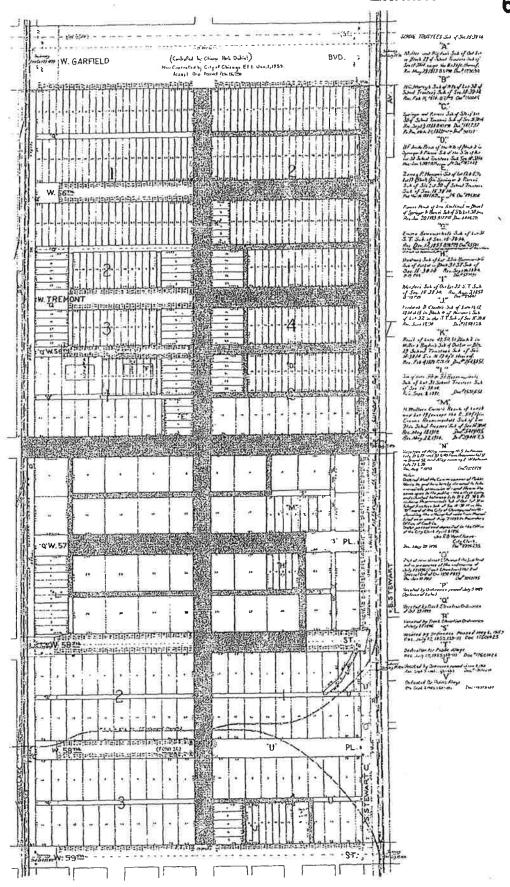
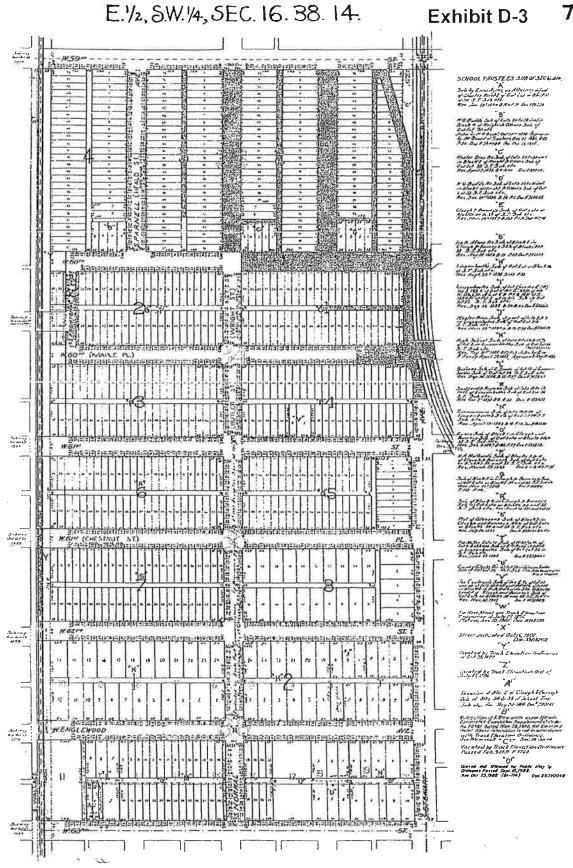


EXHIBIT D-3 to Neighborhood Investment Fund Agreement STREETS AND ALLEYS TO BE VACATED



NEIGHBORHOOD INVESTMENT FUND AGREEMENT

This NEIGHBORHOOD INVESTMENT FUND AGREEMENT ("Agreement") is made on or as of the day of November, 2013 (the "Effective Date"), by and between the CITY OF CHICAGO, an Illinois municipal corporation and home rule unit of local government ("City"), acting by and through its Department of Housing and Economic Development (together with any successor department thereto, "DHED"), having its principal offices at City Hall, Room 1000, 121 North LaSalle Street, Chicago, Illinois 60602 and NORFOLK SOUTHERN RAILWAY COMPANY, a Virginia corporation ("Developer"), whose offices are located at 1200 Peachtree Street, N.E., 12th Floor, Atlanta, GA 30309.

RECITALS

WHEREAS, Developer intends to develop, in phases, on certain land to be acquired from the City and certain land owned or to be acquired by Developer, all in the area generally bounded by Garfield Boulevard on the north, West 60th Place on the south, South Wallace Street on the west, and South Shields Avenue on the east, as depicted on Exhibit A attached hereto (the "Project Area"), an expansion to Developer's existing 47th Street Intermodal Railroad Facility, as more fully described on Exhibit B attached hereto (the "Project"); and

WHEREAS, Developer has offered to contribute to the City the sum of Three Million Dollars (\$3,000,000) for the sole purposes of (1) retrofitting the twelve (12) forklifts and side loaders currently operating on the Project site (approximately \$1,000,000), (2) funding additional public (or private subject to City Council approval) environmental projects and improvements in the vicinity of the Project (approximately \$1,000,000), and (3) funding public (or private subject to City Council approval) economic development initiatives, including job readiness and job training programs (approximately \$1,000,000); and

WHEREAS, with respect to expenditures approved under (2) and (3) above, the City shall consult with community representatives (including, without limitation, any advisory committee formed to review or monitor expenditures under this Agreement) to determine the best use of funds dedicated to environmental improvements and economic development.

NOW, THEREFORE, in consideration of the mutual covenants and agreements contained herein, and for other good and valuable consideration, the receipt and sufficiency of which are hereby acknowledged, the parties agree as follows:

SECTION 1. INCORPORATION OF RECITALS.

The foregoing recitals constitute an integral part of this Agreement and are incorporated herein by this reference with the same force and effect as if set forth herein as agreements of the parties.

SECTION 2. DEVELOPER'S PAYMENTS TO THE CITY.

Developer's Three Million Dollar (\$3,000,000) contribution to the City shall be paid to the City as follows:

- 1. Two Million Dollars (\$2,000,000) upon the City's conveyance of at least ninety-seven (97) lots within the Project Area; and
- 2. Two Hundred Fifty Thousand Dollars (\$250,000) at least five (5) days in advance of the Developer's first recording of a street or alley vacation ordinance and associated plat of vacation, for any street or alley within the Project Area that is depicted in Exhibit D attached hereto.
- 3. Two Hundred Fifty Thousand Dollars (\$250,000) at least five (5) days in advance of the Developer's first recording of a street or alley vacation ordinance and associated plat of vacation, for any street or alley within the Project Area that is depicted in Exhibit D-1 attached hereto.
- 4. Two Hundred Fifty Thousand Dollars (\$250,000) at least five (5) days in advance of the Developer's first recording of a street or alley vacation ordinance and associated plat of vacation, for any street or alley within the Project Area that is depicted in Exhibit D-2 attached hereto.
- 5. Two Hundred Fifty Thousand Dollars (\$250,000) at least five (5) days in advance of the Developer's first recording of a street or alley vacation ordinance and associated plat of vacation, for any street or alley within the Project Area that is depicted in Exhibit D-3 attached hereto.

Subject to the Developer's making payments to the City in accordance with Section 2 of this Agreement, the Developer shall not be required to make any payments under the Commercial Vacation Program for the City's vacation of the streets and alleys described in Exhibits D through D-3 hereof, other than the payment of application fees and recording costs.

SECTION 3. ADDITIONAL OBLIGATIONS OF THE DEVELOPER.

The Developer covenants that it shall:

- 1. Developer shall retrofit its twelve (12) forklifts and side loaders currently operating at the 47th Street Intermodal Railroad Facility by replacing existing diesel engines with Tier 4 diesel engines and/or natural gas or other engines that meet or exceed Tier 4 emissions standards ("Qualifying Engines"). Developer shall begin the retrofitting process, such as ordering engines, within three (3) months after the closing on the purchase of City lots in accordance with Section 2, subsection 1 above, and shall complete the retrofits within 36 months after commencing the work. The City (or an escrow agent selected by the City) shall disburse the funds to the Developer upon receipt of evidence of expenditures.
- 2. At such time as intermodal operations commence on any of the properties within the Project Area, Developer shall use its best efforts to insure that any new lift equipment to be acquired for its 47th Street intermodal operations will contain Qualifying Engines.
- 3. Developer shall require its contractor to replace or upgrade 36 of its 38 hostlers with Qualifying Engines by the end of 2018 at Developer's or its contractor's sole expense.

- 4. Developer shall continue to work with the local aldermen to alert her/him of potential hiring opportunities and conduct within the city limits of the City at least two (2) job fairs per calendar year.
- 5. In acquiring properties within the Project Area, Developer shall use condemnation against owner-occupants only when negotiations to reach an amicable settlement have broken down. Such residents shall be treated fairly, and shall be offered relocation benefits in accord with the Uniform Relocation Act, as required by law. With respect to such condemnation proceedings, the City agrees to provide statements of support for the Project and testimony in court as to the public benefits that the Project is expected to generate.
- 6. Developer shall provide regular maintenance of its property, including its retaining walls, along Garfield Boulevard, from South Princeton Avenue to South Normal Avenue, including prompt graffiti removal.
- 7. Developer shall convey its interest in the 58th/59th Street Englewood line to the City in exchange for City land or other consideration of approximately equivalent value (to be determined) for a future nature and recreational resource for the community (e.g., linear park and bike trail).

SECTION 4. OBLIGATIONS OF THE CITY.

The City covenants that beginning on the Effective Date and ending December 31, 2022:

- 1. To facilitate industrial development opportunities, DHED shall use its best efforts to use rezoning, possible property acquisitions, the expansion of TIF Districts, and other tools at its disposal to encourage industrial development opportunities (e.g., warehousing, distribution, & light manufacturing) within the area between the Property and the Dan Ryan Expressway to the east, as depicted on Exhibit C attached hereto (such area, the "Greater Project Area"). Developer acknowledges and agrees that the City has not committed to and is not obligated to provide any funding, TIF or otherwise, for any Developer expenses, including, but not limited to, Developer's expenses relating to changes in the grade of its facilities (e.g., new bridges).
- 2. The City commits to closing and vacating the streets as indicated on the plans attached hereto as Exhibits D, D-1, D-2 and D-3. Streets and alleys shall be closed at such point as they are no longer needed to support occupied residences, or when reasonably equivalent alternate access remains available. The lands thus vacated shall be conveyed at no cost to Developer. The cost of any required utility relocations shall be borne by Developer. No ordinance authorizing a street or alley vacation shall be recorded until Developer has acquired the lands on either side of the applicable street or alley segment to be vacated. DHED agrees to work cooperatively with Developer on all street vacations, including using its best efforts to expedite utility coordination and ultimate closure.
- 3. The City shall work with Developer on issues related to City foreclosure of certain demolition liens and with potential tax sales within the Project Area, with the goal of facilitating the conveyance of affected properties to Developer.
- 4. The City shall work cooperatively with Developer regarding landscaping plan reviews, traffic studies, stormwater plans, drainage plans, underground utility studies, and other reviews related to the Project, with the objective of expediting the process wherever possible. In as

much as development of the Project is to occur in stages, it is expressly understood that the City shall waive landscaping requirements for incremental stages of development along streets that are ultimately to be vacated. Notwithstanding the above, if the development of the Project is Interstate Commerce Commission Transportation Act of 1995, P.L. 104-88, exempt, Developer is not subject to the landscaping requirements of the City.

- 5. To the extent required, the City shall support the erection of bridge structures crossing Garfield Blvd. and 59th Street at proceedings before the Illinois Commerce Commission. The proposed crossings may also require changes in grade of the roadways passing beneath. The Garfield Blvd. crossing(s) each may consist of two bridges spanning the travel lanes and earthen embankment over the median. The City approval of any such changes shall not be unreasonably withheld.
- 6. The City shall continue to support CREATE Program and its component projects, including Grand Crossing Project P4, per the Final Feasibility Plan as amended. For purposes of this Agreement, any reference to the City's obligation to "support", specifically excludes financial support. The City will also duly consider support of any future efforts by Developer to pursue public funding in order to cover a portion of the total construction costs of phased expansion segments which will become part of the 47th Street Intermodal Facility, as well as the incorporation of new technologies and equipment at the facility.
- 7. The City acknowledges that as of the Effective Date the Interstate Commerce Commission Termination Act preempts local zoning authority in the Project Area provided that: (i) the Project Area is used for the construction, acquisition, operation, abandonment or discontinuance of Developer's intermodal facility (the "Activities"), (ii) Developer uses such facility solely for the interstate transportation of passengers or property, and (iii) the Surface Transportation Board has exclusive jurisdiction over the Activities.
- 8. To the extent that public hearings or meetings may be required in conjunction with property acquisitions, DHED shall work with Developer in facilitating any public statements or news releases, and shall be supportive of the Project.
- 9. The City shall work cooperatively with the Developer regarding the Developer's proposals relating to the development of tractor-trailer access to and from the Project Area in the vicinity of 59th & Parnell Streets.

SECTION 4. DEFAULT.

If Developer fails to timely make a payment in accordance with Section 2 above or fails to comply with its other obligations as set forth in Section 3 above, and if such default is not cured within ninety (90) days of written notice from the City to Developer, the City may terminate this Agreement, and exercise any and all remedies available to it at law or in equity.

SECTION 5. CONFLICT OF INTEREST; CITY'S REPRESENTATIVES NOT INDIVIDUALLY LIABLE.

Developer represents and warrants that no agent, official or employee of the City shall have any personal interest, direct or indirect, in Developer, this Agreement, the Property or the Project, nor shall any such agent, official or employee participate in any decision relating to this Agreement which affects his or her personal interests or the interests of any corporation,

partnership, association or other entity in which he or she is directly or indirectly interested. No agent, official or employee of the City shall be personally liable to Developer or any successor in interest in the event of any default or breach by the City or for any amount which may become due to Developer or successor or with respect to any commitment or obligation of the City under the terms of this Agreement.

SECTION 6. INDEMNIFICATION.

Developer agrees to indemnify, defend and hold the City harmless from and against any Losses suffered or incurred by the City arising from or in connection with: (a) the failure of Developer to perform its obligations under this Agreement; (b) any misrepresentation or omission made by Developer or any Developer agent; and (c) the failure of Developer to redress any misrepresentations or omissions in this Agreement or any other agreement relating hereto. This indemnification shall survive any termination of this Agreement (regardless of the reason for such termination).

SECTION 7. REPRESENTATIONS AND WARRANTIES.

- 7.1 Representations and Warranties of Developer. To induce the City to execute this Agreement and perform its obligations hereunder, Developer represents, warrants and covenants to the City that as of the Effective Date and as of the Closing Date the following shall be true, accurate and complete in all respects:
 - (a) Developer is a Virginia corporation, validly existing and in good standing under the laws of the State of Virginia and the State of Illinois, with full power and authority to acquire, own and redevelop the Property, and the persons signing this Agreement on behalf of Developer have the authority to do so.
 - (b) All certifications and statements contained in the Economic Disclosure Statements submitted to the City by Developer (and any legal entity holding an interest in Developer) are true, accurate and complete.
 - (c) Developer's execution, delivery and performance of this Agreement and all instruments and agreements contemplated hereby will not, upon the giving of notice or lapse of time, or both, result in a breach or violation of, or constitute a default under, any other agreement to which Developer, or any party affiliated with Developer, is a party or by which Developer or the Property is bound.
 - (d) No action, litigation, investigation or proceeding of any kind is pending or anticipated to be filed against Developer, or any party affiliated with Developer, by or before any court, governmental commission, board, bureau or any other administrative agency, and Developer knows of no facts which could give rise to any such action, litigation, investigation or proceeding, which could: (i) affect the ability of Developer to perform its obligations hereunder; or (ii) materially affect the operation or financial condition of Developer.
 - (e) Developer is now and for the term of the Agreement shall remain solvent and able to pay its debts as they mature.

- (f) Developer is not in default with respect to any indenture, loan agreement, mortgage, note or any other agreement or instrument related to the borrowing of money to which Developer is a party or by which Developer is bound.
- 7.2 <u>Representations and Warranties of the City</u>. To induce Developer to execute this Agreement and perform its obligations hereunder, the City hereby represents and warrants to Developer that the City has authority under its home rule powers to execute and deliver this Agreement and perform the terms and obligations contained herein.
- 7.3 <u>Survival of Representations and Warranties</u>. Each of the parties agrees that all warranties, representations, covenants and agreements contained in this <u>Section 7</u> and elsewhere in this Agreement are true, accurate and complete as of the Effective Date and shall survive the Effective Date and be in effect throughout the term of the Agreement.

SECTION 8. NOTICES.

Any notice, demand or communication required or permitted to be given hereunder shall be given in writing at the addresses set forth below by any of the following means: (a) personal service; (b) facsimile; (c) overnight courier; or (d) registered or certified first class mail, postage prepaid, return receipt requested:

If to the City:

City of Chicago

Department of Housing and Economic

Development

121 North LaSalle Street, Room 1000

Chicago, Illinois 60602 Attn: Commissioner

With a copy to:

City of Chicago Department of Law

121 North LaSalle Street, Room 600

Chicago, Illinois 60602

Attn: Real Estate and Land Use Division

If to Developer:

Norfolk Southern Railway Company

1200 Peachtree Street, N.E.

12th Floor

Atlanta, GA 30309 Attn: Linda V. Hill

With a copy to:

Thomas J. Murphy PC 111 W Washington St.

Suite 1920

Chicago, IL 60602-2719

Any notice, demand or communication given pursuant to either clause (a) or (b) hereof shall be deemed received upon such personal service or upon confirmed transmission by facsimile, respectively, provided that such facsimile transmission is confirmed as having occurred prior to 5:00 p.m. on a business day. If such transmission occurred after 5:00 p.m. on a business day or on a non-business day, it shall be deemed to have been given on the next business day. Any

notice, demand or communication given pursuant to clause (c) shall be deemed received on the business day immediately following deposit with the overnight courier. Any notice, demand or communication sent pursuant to clause (d) shall be deemed received three (3) business days after mailing. The parties, by notice given hereunder, may designate any further or different addresses to which subsequent notices, demands or communications shall be given. The refusal to accept delivery by any party or the inability to deliver any communication because of a changed address of which no notice has been given in accordance with this <u>Section 8</u> shall constitute delivery.

SECTION 9. BUSINESS RELATIONSHIPS.

Developer acknowledges (a) receipt of a copy of Section 2-156-030 (b) of the Municipal Code of Chicago, (b) that it has read such provision and understands that pursuant to such Section 2-156-030 (b) it is illegal for any elected official of the City, or any person acting at the direction of such official, to contact, either orally or in writing, any other City official or employee with respect to any matter involving any person with whom the elected City official or employee has a "Business Relationship" (as defined in Section 2-156-080 of the Municipal Code of Chicago), or to participate in any discussion in any City Council committee hearing or in any City Council meeting or to vote on any matter involving the person with whom an elected official has a Business Relationship, and (c) notwithstanding anything to the contrary contained in this Agreement, that a violation of Section 2-156-030 (b) by an elected official, or any person acting at the direction of such official, with respect to any transaction contemplated by this Agreement shall be grounds for termination of this Agreement and the transactions contemplated hereby. Developer hereby represents and warrants that no violation of Section 2-156-030 (b) has occurred with respect to this Agreement or the transactions contemplated hereby.

SECTION 10. PATRIOT ACT CERTIFICATION.

Developer represents and warrants that neither Developer nor any Affiliate (as hereafter defined) thereof is listed on any of the following lists maintained by the Office of Foreign Assets Control of the U.S. Department of the Treasury, the Bureau of Industry and Security of the U.S. Department of Commerce or their successors, or on any other list of persons or entities with which the City may not do business under any applicable Laws: the Specially Designated Nationals List, the Denied Persons List, the Unverified List, the Entity List and the Debarred List. For purposes of this Section 10 only, an "Affiliate" shall be deemed to be a person or entity that, directly or indirectly, through one or more intermediaries, controls, is controlled by or is under common control with Developer, and a person or entity shall be deemed to be controlled by another person or entity, if controlled in any manner whatsoever that results in control in fact by that other person or entity (or that other person or entity and any persons or entities with whom that other person or entity is acting jointly or in concert), whether directly or indirectly and whether through share ownership, a trust, a contract or otherwise.

SECTION 11. PROHIBITION ON CERTAIN CONTRIBUTIONS PURSUANT TO MAYORAL EXECUTIVE ORDER NO. 2011-4.

Developer agrees that Developer, any person or entity who directly or indirectly has an ownership or beneficial interest in Developer of more than 7.5 percent ("Owners"), spouses and domestic partners of such Owners, Developer's contractors (i.e., any person or entity in direct contractual privity with Developer regarding the subject matter of this Agreement) ("Contractors"), any person or entity who directly or indirectly has an ownership or beneficial

interest in any Contractor of more than 7.5 percent ("<u>Sub-owners</u>") and spouses and domestic partners of such Sub-owners (Developer and all the other preceding classes of persons and entities are together the "<u>Identified Parties</u>"), shall not make a contribution of any amount to the Mayor of the City of Chicago (the "<u>Mayor</u>") or to his political fundraising committee (a) after execution of this Agreement by Developer, (b) while this Agreement or any Other Contract (as hereinafter defined) is executory, (c) during the term of this Agreement or any Other Contract, or (d) during any period while an extension of this Agreement or any Other Contract is being sought or negotiated. This provision shall not apply to contributions made prior to May 16, 2011, the effective date of Executive Order 2011-4.

Developer represents and warrants that from the later of (a) May 16, 2011, or (b) the date the City approached Developer, or the date Developer approached the City, as applicable, regarding the formulation of this Agreement, no Identified Parties have made a contribution of any amount to the Mayor or to his political fundraising committee.

Developer agrees that it shall not: (a) coerce, compel or intimidate its employees to make a contribution of any amount to the Mayor or to the Mayor's political fundraising committee; (b) reimburse its employees for a contribution of any amount made to the Mayor or to the Mayor's political fundraising committee; or (c) bundle or solicit others to bundle contributions to the Mayor or to his political fundraising committee.

Developer agrees that the Identified Parties must not engage in any conduct whatsoever designed to intentionally violate this provision or Mayoral Executive Order No. 2011-4 or to entice, direct or solicit others to intentionally violate this provision or Mayoral Executive Order No. 2011-4.

Notwithstanding anything to the contrary contained herein, Developer agrees that a violation of, non-compliance with, misrepresentation with respect to, or breach of any covenant or warranty under this <u>Section 11</u> or violation of Mayoral Executive Order No. 2011-4 constitutes a breach and default under this Agreement, and under any Other Contract for which no opportunity to cure will be granted, unless the City, in its sole discretion, elects to grant such an opportunity to cure. Such breach and default entitles the City to all remedies (including, without limitation, termination for default) under this Agreement, and under any Other Contract, at law and in equity. This provision amends any Other Contract and supersedes any inconsistent provision contained therein.

If Developer intentionally violates this provision or Mayoral Executive Order No. 2011-4 prior to the Closing, the City may elect to decline to close the transaction contemplated by this Agreement.

For purposes of this provision:

- (a) "Bundle" means to collect contributions from more than one source, which contributions are then delivered by one person to the Mayor or to his political fundraising committee.
- (b) "Other Contract" means any other agreement with the City to which Developer is a party that is (i) formed under the authority of Chapter 2-92 of the Municipal Code of Chicago; (ii) entered into for the purchase or lease of real or personal property; or (iii)

for materials, supplies, equipment or services which are approved or authorized by the City Council.

- (c) "Contribution" means a "political contribution" as defined in Chapter 2-156 of the Municipal Code of Chicago, as amended.
- (d) Individuals are "domestic partners" if they satisfy the following criteria:
 - a. they are each other's sole domestic partner, responsible for each other's common welfare; and
 - b. neither party is married; and
 - c. the partners are not related by blood closer than would bar marriage in the State of Illinois; and
 - d. each partner is at least 18 years of age, and the partners are the same sex, and the partners reside at the same residence; and
 - e. two of the following four conditions exist for the partners:
 - 1. The partners have been residing together for at least 12 months.
 - 2. The partners have common or joint ownership of a residence.
 - 3. The partners have at least two of the following arrangements:
 - (A) joint ownership of a motor vehicle;
 - (B) joint credit account;
 - (C) a joint checking account;
 - (D) a lease for a residence identifying both domestic partners as tenants.
 - 4. Each partner identifies the other partner as a primary beneficiary in a will.
- (e) "Political fundraising committee" means a "political fundraising committee" as defined in Chapter 2-156 of the Municipal Code of Chicago, as amended.

SECTION 12. MISCELLANEOUS.

The following general provisions govern this Agreement:

- 12.1 <u>Counterparts</u>. This Agreement may be executed in any number of counterparts, each of which shall be deemed an original and all of which, taken together, shall constitute a single, integrated instrument.
- 12.2 <u>Cumulative Remedies</u>. The remedies of any party hereunder are cumulative and the exercise of any one or more of such remedies shall not be construed as a waiver of any

other remedy herein conferred upon such party or hereafter existing at law or in equity, unless specifically so provided herein.

- 12.3 <u>Date for Performance</u>. If the final date of any time period set forth herein falls on a Saturday, Sunday or legal holiday under the laws of Illinois or the United States of America, then such time period shall be automatically extended to the next business day.
- 12.4 <u>Entire Agreement; Modification.</u> This Agreement constitutes the entire agreement between the parties with respect to the subject matter hereof and supersedes any prior agreements, negotiations and discussions. This Agreement may not be modified or amended in any manner without the prior written consent of the parties hereto. No term of this Agreement may be waived or discharged orally or by any course of dealing, but only by an instrument in writing signed by the party benefitted by such term.
- 12.5 <u>Exhibits</u>. All exhibits referred to herein and attached hereto shall be deemed part of this Agreement.
- 12.6 <u>Force Majeure</u>. Neither the City nor Developer shall be considered in breach of its obligations under this Agreement in the event of a delay due to unforeseeable events or conditions beyond the reasonable control of the party affected which in fact interferes with the ability of such party to discharge its obligations hereunder, including, without limitation, fires, floods, strikes, shortages of material and unusually severe weather or delays of subcontractors due to such causes. The time for the performance of the obligations shall be extended only for the period of the delay and only if the party relying on this section requests an extension in writing within twenty (20) days after the beginning of any such delay.
- 12.7 <u>Governing Law</u>. This Agreement shall be governed by and construed in accordance with the laws of the State of Illinois, without regard to choice of laws.
- 12.8 <u>Headings</u>. The headings of the various sections and subsections of this Agreement have been inserted for convenience of reference only and shall not in any manner be construed as modifying, amending or affecting in any way the express terms and provisions hereof.
- 12.9 <u>No Merger</u>. The terms of this Agreement shall not be merged with the Deed, and the delivery of the Deed shall not be deemed to affect or impair the terms of this Agreement.
- 12.10 No Waiver. No waiver by the City with respect to any specific default by Developer shall be deemed to be a waiver of the rights of the City with respect to any other defaults of Developer, nor shall any forbearance by the City to seek a remedy for any breach or default be deemed a waiver of its rights and remedies with respect to such breach or default, nor shall the City be deemed to have waived any of its rights and remedies unless such waiver is in writing.
- 12.11 <u>Severability</u>. If any term of this Agreement or any application thereof is held invalid or unenforceable, the remainder of this Agreement shall be construed as if such invalid part were never included herein and this Agreement shall be and remain valid and enforceable to the fullest extent permitted by law.

12.12 <u>Successors and Assigns</u>. Except as otherwise provided in this Agreement, the terms and conditions of this Agreement shall apply to and bind the successors and assigns of the parties.

SECTION 13. FAILURE TO MAINTAIN ELIGIBILITY TO DO BUSINESS WITH THE CITY.

Failure by Developer or any controlling person (as defined in Section 1-23-010 of the Municipal Code of Chicago) thereof to maintain eligibility to do business with the City of Chicago as required by Section 1-23-030 of the Municipal Code of Chicago shall be grounds for termination of the Agreement and the transactions contemplated thereby. Developer shall at all times comply with Section 2-154-020 of the Municipal Code of Chicago.

SECTION 14. INSPECTOR GENERAL AND LEGISLATIVE INSPECTOR GENERAL.

It is the duty of every officer, employee, department, agency, contractor, subcontractor, developer and licensee of the City, and every applicant for certification of eligibility for a City contract or program, to cooperate with the City's Legislative Inspector General and with the City's Inspector General in any investigation or hearing undertaken pursuant to Chapters 2-55 and 2-56, respectively, of the Municipal Code of Chicago. Developer understands and will abide by all provisions of Chapters 2-55 and 2-56 of the Municipal Code of Chicago.

SECTION 15. SHAKMAN.

- 15.1 The City is subject to the May 31, 2007 Order entitled "Agreed Settlement Order and Accord" (the "Shakman Accord") and the August 16, 2007 "City of Chicago Hiring Plan" (the "City Hiring Plan") entered in Shakman v. Democratic Organization of Cook County, Case No 69 C 2145 (United States District Court for the Northern District of Illinois). Among other things, the Shakman Accord and the City Hiring Plan prohibit the City from hiring persons as governmental employees in non-exempt positions on the basis of political reasons or factors.
- 15.2 Developer is aware that City policy prohibits City employees from directing any individual to apply for a position with Developer, either as an employee or as a subcontractor, and from directing Developer to hire an individual as an employee or as a subcontractor. Accordingly, Developer must follow its own hiring and contracting procedures, without being influenced by City employees. Any and all personnel provided by Developer under this Agreement are employees or subcontractors of Developer, not employees of the City of Chicago. This Agreement is not intended to and does not constitute, create, give rise to, or otherwise recognize an employer-employee relationship of any kind between the City and any personnel provided by Developer.
- 15.3 Developer will not condition, base, or knowingly prejudice or affect any term or aspect to the employment of any personnel provided under this Agreement, or offer employment to any individual to provide services under this Agreement, based upon or because of any political reason or factor, including, without limitation, any individual's political affiliation, membership in a political organization or party, political support or activity, political financial contributions, promises of such political support, activity or financial contributions, or such individual's political sponsorship or recommendation. For purposes of this Agreement, a political organization or party is an identifiable group or entity that has as its primary purpose the support of or opposition to candidates for elected public office. Individual political activities are

the activities of individual persons in support of or in opposition to political organizations or parties or candidates for elected public office.

15.4 In the event of any communication to Developer by a City employee or City official in violation of <u>Section 15.2</u> above, or advocating a violation of <u>Section 15.3</u> above, Developer will, as soon as is reasonably practicable, report such communication to the Hiring Oversight Section of the City's Office of the Inspector General ("<u>IGO Hiring Oversight</u>"), and also to the head of the relevant City Department utilizing services provided under this Agreement. Developer will also cooperate with any inquiries by IGO Hiring Oversight or the *Shakman* Monitor's Office related to the contract.

(Signature Page Follows)

IN WITNESS WHEREOF, the parties have caused this Agreement to be executed on or as of the date first above written.

IN WITNESS WHEREOF, the parties have caused this Agreement to be executed on or as of the date first above written.

| CITY OF CHICAGO, an Illinois municipal corporation |
|--------------------------------------------------------------------|
| By: Andrew J. Mooney Commissioner of the Department of Housing and |
| NORFOLK SOUTHERN RAILWAY COMPANY, a |
| Virginia corporation By: By: |
| F. Blair Wimbush Vice President Real Estate & Corporate |
| Sustainability Officer |

| STATE OF ILLINOIS |)) SS. |
|-----------------------------------------------------------------------------------------------------------------------------------------------------------------------------------|---------------------------------------------------------------------------------------------------------------------------------------------------------------------------------------------------------------------------------------------------------------------------------------------------------------------------------------------------------------------------------------------------------------------------------------------------------------------------------------------------------------------------|
| COUNTY OF COOK |) 55. |
| hereby certify that Andrew Economic Development of t known to me to be the sam appeared before me this day said Commissioner, he sign given by the City of Chicago | Notary Public in and for said County, in the State aforesaid, do J. Mooney, Commissioner of the Department of Housing and the City of Chicago, an Illinois municipal corporation, personally be person whose name is subscribed to the foregoing instrument, in person and, being first duly sworn by me, acknowledged that, as led and delivered the foregoing instrument pursuant to authority as his free and voluntary act and as the free and voluntary act and ration, for the uses and purposes therein set forth. |
| GIVEN under my nota | arial seal this day of November, 2013. |
| OFFICIAL SEAL PATRICIA SULEWSKI NOTARY PUBLIC - STATE OF ILLINOIS MY COMMISSION EXPIRES:05/07/14 | Patricia Sulewskii NOTARY PUBLIC |
| STATE OF GEORGIA |)) SS. |
| COUNTY OF FULTON | j . |
| hereby certify that F. Blair W Officer of Norfolk Southern R to me to be the same person before me this day in person and delivered the foregoing | Notary Public in and for said County, in the State aforesaid, do limbush, the Vice President Real Estate & Corporate Sustainability ailway Company, a Virginia for-profit corporation, personally known whose name is subscribed to the foregoing instrument, appeared and, being first duly sworn by me, acknowledged that he signed instrument pursuant to authority given by said corporation, as his as the free and voluntary act and deed of said corporation, for the et forth. |
| GIVEN under my nota | arial seal this day of November, 2013. |
| | |
| | NOTARY PUBLIC |

| STATE OF ILLINOIS |) |
|-------------------|-------|
| |) SS. |
| COUNTY OF COOK |) |

I, the undersigned, a Notary Public in and for said County, in the State aforesaid, do hereby certify that Andrew J. Mooney, Commissioner of the Department of Housing and Economic Development of the City of Chicago, an Illinois municipal corporation, personally known to me to be the same person whose name is subscribed to the foregoing instrument, appeared before me this day in person and, being first duly sworn by me, acknowledged that, as said Commissioner, he signed and delivered the foregoing instrument pursuant to authority given by the City of Chicago as his free and voluntary act and as the free and voluntary act and deed of said municipal corporation, for the uses and purposes therein set forth.

GIVEN under my notarial seal this ____ day of November, 2013.

NOTARY PUBLIC

| Virginier | | |
|------------------|---|-----|
| STATE OF GEORGIA |) | 00 |
| COUNTY OF FULTON |) | SS. |

I, the undersigned, a Notary Public in and for said County, in the State aforesaid, do hereby certify that F. Blair Wimbush, the Vice President Real Estate & Corporate Sustainability Officer of Norfolk Southern Railway Company, a Virginia for-profit corporation, personally known to me to be the same person whose name is subscribed to the foregoing instrument, appeared before me this day in person and, being first duly sworn by me, acknowledged that he signed and delivered the foregoing instrument pursuant to authority given by said corporation, as his free and voluntary act and as the free and voluntary act and deed of said corporation, for the uses and purposes therein set forth.

GIVEN under my notarial seal this day of November, 2013.

NOTARY PUBLIC

They Commission expires Jule 30,2017

EXHIBIT A to Neighborhood Investment Fund Agreement

DEPICTION OF PROJECT AREA




EXHIBIT B to Neighborhood Investment Fund Agreement

PROJECT

(sub) Exhibit B to Neighborhood Investment Fund Agreement

Project

The Developer will utilize the Property for an expansion to its existing intermodal facility and for other related railroad facilities. The Project will occupy approximately 84 acres between W. Garfield Blvd. and W. 60th Street and will include: the demolition of acquired structures, construction of trailer and container parking lots, addition of tracks and related appurtenances, construction of new and rehabilitation of existing street overpasses, construction of buildings and a truck entrance/exit. It is anticipated that the Project will take approximately 10 years to complete.

The First Phase consists generally of grading, paving, and other work to build approximately 330 trailer and container parking spots linked to Developer's existing intermodal facility via an existing bridge over W. Garfield Blvd. The First Phase also includes the construction of a new connection track between the Developer's main tracks and a Developer track located adjacent to the METRA main tracks by using an existing rail bridge over S. Normal Blvd., and the construction of a new wye track leading between the new connection track and Developer's main tracks.

Phase 2 of the Project consist generally of grading, paving, and other work necessary to build additional trailer and container parking spots between W. Garfield Blvd. and W. 59th Street.

Phase 3 of the Project consists generally of a further parking expansion (to the south and east of the Phase 2 parking area), the construction of new loading and unloading tracks south of W. Garfield Blvd., the installation of a supplemental intermodal facility truck entrance / exit off of W. 59th Street, and the construction of new track and road bridges over W. Garfield Blvd. and W. 59th Street. The relocation of the connection track and wye track built in the First Phase may also be necessary.

The design plans for Phases 2 and 3 are in a conceptual stage, and are subject to revision based on commercial needs, funding availability, and engineering considerations.

EXHIBIT C to Neighborhood Investment Fund Agreement <u>DEPICTION OF GREATER PROJECT AREA</u>





EXHIBIT D to Neighborhood Investment Fund Agreement SECTION 2.2. - STREETS AND ALLEYS TO BE VACATED



own of Loke / Paga 65

EXHIBIT D-1 to Neighborhood Investment Fund Agreement

SECTION 2.3 - STREETS AND ALLEYS TO BE VACATED

Now Controlled by City of Chicago Eff. clam 1,1959.
Account the Rossed Fabilities

W. GARFIELD

STOOK TROTECS SLO of Section 4 Marie Co de of Selo 10 to

An

An

Marie Maller and Marient Selection Select

Marie Marie Tyl Select Selection Select

Select Marie and Property Select

Mary 2011) 85 25 Select

Mary 2011 85 Select

Mary 2011




EXHIBIT D-2 to Neighborhood Investment Fund Agreement STREETS AND ALLEYS TO BE VACATED





EXHIBIT D-3 to Neighborhood Investment Fund Agreement STREETS AND ALLEYS TO BE VACATED





DEPARTMENT OF PLANNING AND DEVELOPMENT CITY OF CHICAGO

MEMORANDUM

To: The Honorable Pat Dowell

Chairman, Committee on the Budget and Government Operations

From: Maurice D. Cox

Commissioner

Department of Planning and Development

CC: Tiffany Sostrin

Mayor's Office of Intergovernmental Affairs

Date: November 12, 2019

Re: Request for Information from Annual Appropriation Committee Hearing

ID#: 54-15 Trail

The attached information is in response to questions posed at our department's hearing on November 7, 2019 to discuss the proposed 2020 budget.

Alderman Lopez asked for status of Englewood Trail.

The City acquired the former Norfolk Southern abandoned elevated rail line parallel to 59th Street in 2018 and applied for federal Transportation Alternatives Program (TAP) funds in 2017 and 2019 to construct the trail. In both instances, the City did not receive grant funding for this competitive grant program. DPD and CDOT are evaluating next steps to better position the City to secure funds for this project.

As always, please let me know if you have any further questions.



DEPARTMENT OF PLANNING AND DEVELOPMENT CITY OF CHICAGO

MEMORANDUM

To: The Honorable Pat Dowell

Chairman, Committee on the Budget and Government Operations

From: Maurice D. Cox

Commissioner

Department of Planning and Development

CC: Tiffany Sostrin

Mayor's Office of Intergovernmental Affairs

Date: November 12, 2019

Re: Request for Information from Annual Appropriation Committee Hearing

ID#: 54-16 Trail

The attached information is in response to questions posed at our department's hearing on November 7, 2019 to discuss the proposed 2020 budget.

Alderman Lopez asked for status of Century Trail.

The proposed New Century Trail follows the inactive, elevated rail line owned by Canadian National (CN) railway parallel to 49th Street between Damen Avenue and Halsted Street. CN has been internally exploring rail abandonment but has not formally initiated federal abandonment review. Until the rail abandonment process is initiated, the City is not able to proceed with a rails-to-trails project.

As always, please let me know if you have any further questions.



DEPARTMENT OF PLANNING AND DEVELOPMENT CITY OF CHICAGO

MEMORANDUM

To: The Honorable Pat Dowell

Chairman, Committee on the Budget and Government Operations

From: Maurice D. Cox

Commissioner

Department of Planning and Development

CC: Tiffany Sostrin

Mayor's Office of Intergovernmental Affairs

Date: November 12, 2019

Re: Request for Information from Annual Appropriation Committee Hearing

ID#: 54-17 Delegates

The attached information is in response to questions posed at our department's hearing on November 7, 2019 to discuss the proposed 2020 budget.

Alderman Lopez asked for a list of delegate agencies with scope of services and clients services.

DPD funds 10 non-profit organizations as delegate agency partners for the Local Industrial Retention Initiative (LIRI) program. A LIRI program summary from the budget book is attached. Additionally, a list of LIRI agencies by ward, community area and industrial corridors is attached. The scope of work is negotiated individually with each LIRI group, however, a sample contract is also attached. Be advised that contracts for other delegate agencies are managed by BACP.

As always, please let me know if you have any further questions.



Local Industrial Retention Initiative (LIRI) Program Goals and Outcomes 2019

Bureau: Economic Development

Staff Lead: Mary O'Connor and Fariduddin Muhammad

Key Partners: 2019 LIRI Agencies (individual award amounts attached):

• Back of the Yards Neighborhood Council

• Calumet Area Industrial Commission

• Eighteenth Street Development Corporation

• Greater Northwest Chicago Development Corporation

• Greater Southwest Development Corporation

Industrial Council of Nearwest Chicago

• Lawndale Business Renaissance Association

• North Branch Works

Peterson Pulaski Business and Industrial Council

Ravenswood Community Council

Budget for 2019: \$741,223 Request for 2020: \$741,223

Program Description:

The purpose of DPD's Local Industrial Retention Initiative (LIRI) program is to retain, expand, and attract industrial businesses to provide quality jobs for Chicago residents and investment in the City of Chicago. The LIRI program funds not for profit organizations (delegate agencies known as LIRIs) to provide assistance to industrial businesses including identifying and securing funding for property, business, and workforce development; finding the right location; obtaining permits, licenses, and other city services; and networking with other businesses and service providers.

LIRIs work in partnership with the City to ensure the vitality of the City of Chicago's 26 Industrial Corridors, providing key insights and expert analysis to inform City economic development initiatives including identifying real estate opportunities and advocating for infrastructure investments.

Authority:

Section 2-45-040 of the Municipal Code provides the Commissioner of the Department of Planning and Development to "supervise and coordinate the formulation and execution of the projects and programs affecting the present and future physical and social environment of the City to the extent they relate to... industrial development and growth, development of the City's central and outlying business areas, ...redevelopment, [and] employment opportunities..."

Funding Sources:

Corporate funds with \$125,000 TIF reimbursement for marketing TIF programs and/or marketing sites within the TIF area(s) to current or prospective businesses, developers, and investors.

Areas Served:

City-wide, primarily in Chicago's 26 Industrial Corridors

Goals:

- Retain, expand, and attract industrial businesses to provide quality jobs for Chicago residents
- Ensure the vitality of the City of Chicago's 26 Industrial Corridors

Outcomes (Actual through August 31, 2019; Projected through December 31, 2019):

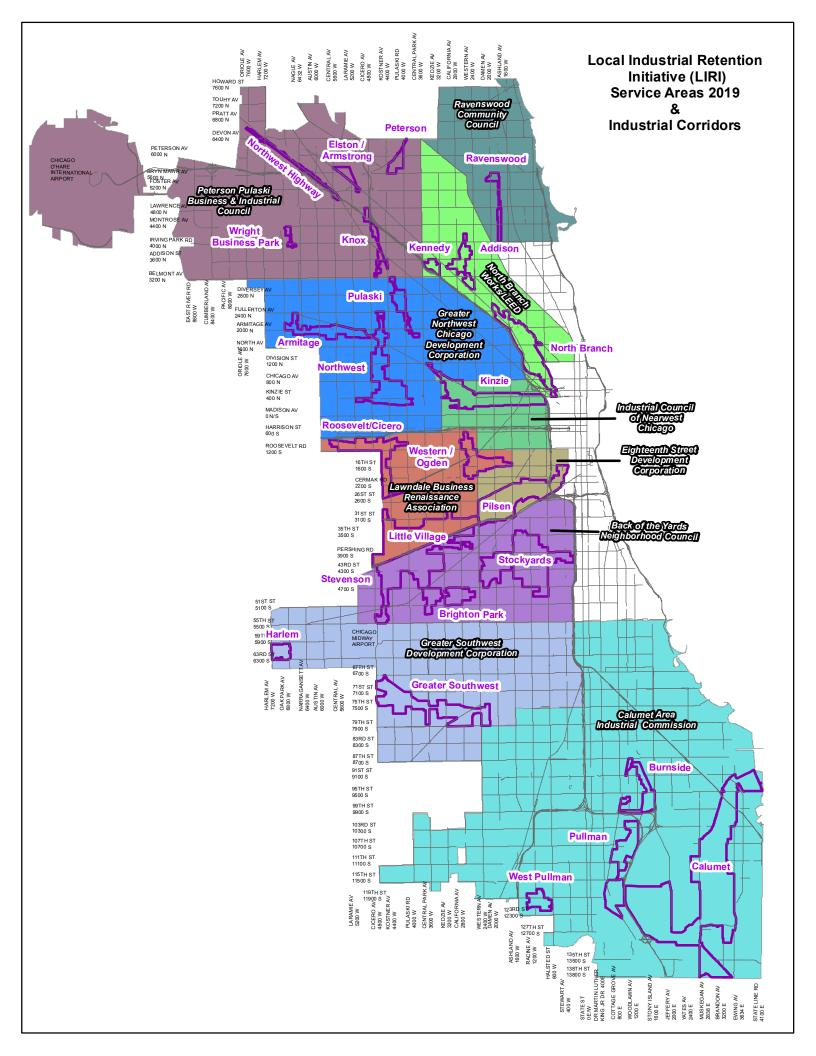
• 1,232 total business engagements, with a projected 1,848 for 2019.

Further Background:

- LIRI partnered with DPD on the TIFWorks 50/50 Program. 7 projects were approved in 2019, with a projected 8 to be approved by the end of 2019. The number of TIFWorks projects is projected to triple from 5 in 2018 to 15 in 2019.
- 10 6(b) projects were approved in 2019, with 1 additional project expected to be approved by the end of the year. Total project costs are \$187 million with \$15 million in 6(b) savings.
- LIRIs marketed and supported 70% of the industrial SBIF projects approved by DPD January through June 2019. These 7 SBIF projects will produce a total investment of \$3 million.
- Beginning in January 2019, LIRIs are tracking their business engagement and projects using ECM v6 client management software. ECM helps LIRIs manage their business services in real time and captures the impact of the LIRI Program on businesses, jobs, and communities across the City of Chicago.

| Agency | Award | Industrial Corridor | Community Area | Ward | % of Corridor in Ward |
|-------------------------------------------------------|----------|---------------------|-----------------------------------------------------------------------------------------------|-----------------------------------------------|-----------------------|
| Back of the Yards Neighborhood Council (BYNC) | \$65,937 | Brighton Park | ARCHER HEIGHTS, BRIGHTON PARK, GAGE PARK, WEST ELSDON | 14 Burke | 97% |
| | | Stevenson | ARCHER HEIGHTS, BRIGHTON PARK, GARFIELD RIDGE, WEST ELSDON | 12 Cardenas 14 Burke | 18% 72% |
| | | Stockyards | BRIDGEPORT, FULLER PARK, MCKINLEY PARK, NEW CITY | 23 Tabares 11 Thompson | 5% 62% |
| | | | | 12 Cardenas 20 Taylor | 29% 7% |
| Calumet Area Industrial Commission (CAIC) | \$96,880 | Burnside | BURNSIDE, CALUMET HEIGHTS, PULLMAN, ROSELAND, SOUTH DEEERING | 8 Harris | 99% |
| | | Calumet | EAST SIDE, HEGEWISCH, SOUTH CHICAGO, SOUTH DEERING | 10 Sadlowski Garza | 100% |
| | | Pullman | PULLMAN, RIVERDALE | 8 Harris 9 Beale | 7% 93% |
| | | West Pullman | WEST PULLMAN | 34 Austin | 100% |
| Eighteenth Street Development Corp (ESDC) | \$50,190 | Pilsen | ARMOUR SQUARE, BRIDGEPORT, LOWER WEST SIDE, MCKINLEY PARK, NEAR WEST | 11 Thompson 25 Sigcho Lopez | 12% 85% |
| Greater Northwest Chicago Development Corp (GNCDC) | \$93,210 | Armitage | AUSTIN, BELMONT CRAGIN, MONTCLARE | 29 Taliaferro 36 Villegas 37 Mitts | 64% 7% 28% |
| | | Northwest | AUSTIN, BELMONT CRAGIN, HERMOSA, HUMBOLDT PARK, WEST GARFIELD PARK | 28 Ervin 36 Villegas 37 Mitts | 39% 13% 46% |
| | | Northwest Highway | EDISON PARK, JEFFERSON PARK, NORWOOD PARK | 41 Napolitano 45 Gardiner | 49% |
| | | Pulaski | AVONDALE, HERMOSA, LOGAN SQUARE | 26 Maldonado 31 Cardona 35 Ramirez Rosa | 18% 74% 8% |
| Greater Ravenswood Chamber of Commerce (GRCC) | \$15,302 | Ravenswood | LAKE VIEW, LINCOLN SQUARE, NORTH CENTER, UPTOWN | 40 Vasquez 47 Martin | 45% 55% |
| Greater Southwest Development Corp (GSDC) | \$73,637 | Greater Southwest | ASHBURN, AUBURN GRESHAM, CHICAGO LAWN, WEST ENGLEWOOD, WEST LAWN | 13 Quinn 18 Curtis | 21% 79% |
| | | Harlem | CLEARING | 23 Tabares | 99% |
| Industrial Council of Nearwest Chicago (ICNC) | \$77,427 | Kinzie | EAST GARFIELD PARK, HUMBOLDT PARK, NEAR WEST SIDE, WEST TOWN | 27 Burnett | 95% |
| | | Little Village | ARCHER HEIGHTS, BRIGHTON PARK, GARFIELD RIDGE, LOWER WEST SIDE, MCKINLEY PARK, SOUTH LAWNDALE | 12 Cardenas 14 Burke 22 Rodriguez | 21% 9% 68% |
| | | | AUSTIN. NORTH LAWNDALF. WEST | 22 Rodriguez | 14% |

| Lawndale Business Renaissance Association (LBRA) | \$119,911 | Roosevelt/Cicero | GARFIELD PARK | 24 Scott | 50% |
|------------------------------------------------------------------------------------|----------------------|----------------------------------|----------------------------------------------------------------------------------------------------------------|----------------------|----------|
| | | | GARTIELD FARK | 29 Taliaferro | 36% |
| | | | EAST GARFIELD PARK, LOWER WEST SIDE, | 24 Scott | 8% |
| | | Western / Ogden | NEAR WEST SIDE, NORTH LAWNDALE, | 25 Sigcho Lopez | 7% |
| | | | SOUTH LAWNDALE | 28 Ervin | 84% |
| | | Addison | AVONDALE, NORTH CENTER | 33 Rodriguez Sanchez | 47% |
| | \$68,764 \$79,965 | | | 47 Martin | 53% |
| North Branch Works (NBW) Peterson Pulaski Business and Industrial Council (PPBIC) | | Kennedy | AVONDALE | 35 Ramirez Rosa | 100% |
| | | North Branch Elston / Armstrong | LINCOLN PARK, LOGAN SQUARE, NEAR NORTH SIDE, WEST TOWN FOREST GLEN, JEFFERSON PARK IRVING PARK, PORTAGE PARK | 2 Hopkins | 30% |
| | | | | 27 Burnett | 52% |
| | | | | 32 Waguespack | 16% |
| | | | | 39 Nugent | 91% |
| | | | | 45 Gardiner | 9% |
| | | | | 30 Reboyras | 28% |
| | | Knox | IRVING PARK, PORTAGE PARK | 45 Gardiner | 71% |
| | | Peterson | FOREST GLEN, NORTH PARK | 39 Nugent | 100% |
| | | Wright Business Park | | 38 Sposato | 100% |
| TOTAL | \$741,223 | | | | <u> </u> |



2019 LIRI Work Plan Deliverables 11/12/19

2019 Work Plan Changes from 2018

- 1. Shift from focus on number of consultations performed to number of unduplicated businesses served.
- 2. Provide businesses support to help them complete their projects from marketing available programs to application to construction/implementation to result.
- 3. Operationalize ECM as client and project management tool.
- 1. Engage ##, eg 120 unduplicated businesses per year (## per month, eg 10 per month) across LIRI service area. (Enter engagement notes into ECM as occur. Reports due monthly)

Diversify the types of businesses engaged, the location of businesses engaged throughout the LIRI's assigned industrial corridors, and the purpose of engagements. Engagements should be strategic with focus on priority businesses and development sites.

- Examples of priority businesses include manufacturers, large employers, businesses new to the area, businesses with current projects, etc.
- 20% of engagements should be for the purpose of needs assessments (in-depth discussion identifying opportunities for business assistance and growth)
- Engagements should include marketing TIF programs and/or marketing sites within the TIF area(s) to current or prospective businesses, developers, and investors, as applicable.
- 2. Business Projects Help ##, eg 12 businesses per year (1 per month) identify and complete projects (Enter projects, tasks, notes, and impacts into ECM as occur. Reports due monthly)
 - Target ##, eg 6 (50%) projects using City programs (Reports due monthly)
 - Enter all existing SBIF projects and tasks into ECM (Due annually February)
 - Identify and enter new projects and tasks into ECM (Reports due monthly)
 - Track and assist with projects in progress and enter into ECM (Reports due monthly)
 - When project is complete, enter project impact data into ECM. If project is terminated, enter reason into ECM. (Reports due quarterly)
 - Projects should include marketing TIF programs and/or marketing sites within the TIF area(s) to current or prospective businesses, developers and investors, as applicable.
- 3. Identify and track assets and liabilities in service area
 - Infrastructure Provide list of needed infrastructure improvements (Due annually April)
 - Priority real estate Identify up to five priority industrial development sites and enter into ECM. Business information should be the property owner or broker, each available site should be listed as a business location with the appropriate "Property Status" field completed per Industrial Corridor. Submit as business engagements on ECM. (Due twice annually – April and October)
- 4. Marketing and Business Outreach
 - Maintain a website that includes DPD-provided information re LIRI and City programs (Due annually – April 8)
 - Organize events as needed. Use ECM to log and report event planning, outreach and attendance (Enter into ECM as occur. Due monthly.)

- Events should include marketing TIF programs and/or marketing sites within the TIF area(s) to current or prospective businesses, developers and investors, as applicable. (Enter into ECM as occur. Due monthly.)
- 5. ECM training/use (On-going/As required)
 - Participate in DPD-provided training and provide feedback
 - Train own agency staff
- 6. Special Projects
 - Industrial Corridor Modernization (ICM) (As required)
 - Actively participate in the ICM process including organizing meetings coordinating business outreach, securing venues, identifying stakeholders, inviting businesses and other community partners, managing attendance, and providing follow up.
 - o Anticipated 2019 ICM corridors: Calumet, Little Village, Pilsen after Q1, Pulaski
 - SBIF and TIFWorks/TIFWorks 50/50 events and marketing (As required)
 - Other projects as requested by DPD (As required)
- 7. Administrative Deliverables
 - Require sources and uses document instead of cost allocation plan (WHEN?)



DEPARTMENT OF PLANNING AND DEVELOPMENT CITY OF CHICAGO

MEMORANDUM

To: The Honorable Pat Dowell

Chairman, Committee on the Budget and Government Operations

From: Maurice D. Cox

Commissioner

Department of Planning and Development

CC: Tiffany Sostrin

Mayor's Office of Intergovernmental Affairs

Date: November 12, 2019

Re: Request for Information from Annual Appropriation Committee Hearing

ID#: 54-18 TIF NIP

The attached information is in response to questions posed at our department's hearing on November 7, 2019 to discuss the proposed 2020 budget.

Alderman Lopez asked for a list of anticipated TIF NIPs.

According to the Department of Housing, there are presently no scheduled rollouts for TIF-NIP funding in 2020. A list of TIF districts with active TIF/NIP funding is attached.

As always, please let me know if you have any further questions.



Active TIF/NIP'S 2019

| TIF District | Fund balances as of 12/31/2018 | 1Q 2019 | 2Q 2019 | 3Q 2019 | 2019 funds expended | Estimated balance of remaining commitments for 2019 | Wards |
|--------------------|--------------------------------------|-------------|--------------|--------------|------------------------|-----------------------------------------------------|----------------------------------------------------------------------------------------------------|
| 63rd & Ashland | \$339,214.96 | \$14,375.00 | \$105,225.00 | \$43,056.00 | \$162,656.00 | \$176,558.96 | 15 th (52.79%) 16 th (46.07%) |
| 47th / Halsted | \$217,442.86 | | · | | \$0.00 | \$217,442.86 | 3 rd (55.54%) 20 th (30.33%) 11 th (14.13%) |
| 47th & King | \$523,121.66 | | \$14,375.00 | \$71,392.00 | \$85,767.00 | \$437,354.66 | 3 rd Ward |
| 119th & Halsted | \$259,269.04 | | \$2,679.50 | \$14,375.00 | \$17,054.50 | \$242,214.54 | 34 th (96.08%) |
| 119th & I-57 | \$302,843.26 | | \$86,146.50 | \$28,750.00 | \$114,896.50 | \$187,946.76 | 34 th (98.70% |
| Bronzeville | \$542,364.27 | | \$40,250.00 | \$68,100.13 | \$108,350.13 | \$434,014.14 | 3 rd Ward |
| Englewood | \$965,206.12 | \$41,860.00 | \$104,190.00 | \$145,308.25 | \$291,358.25 | \$673,847.87 | 16 th (43.19%) 20 th (37.67%) 6 th (13.07%) |
| Midwest | \$418,261.12 | \$20,125.00 | \$28,750.00 | \$62,174.75 | \$111,049.75 | \$307,211.37 | 24 th (48.38%) 28 th (35.68%) 27 th (13.69%) |
| West Woodland | \$57,710.77 | | | \$14,375.00 | \$14,375.00 | \$43,335.77 | 20 th (99.58%) |
| TOTALS | \$5,141,475.97 | \$76,360.00 | \$381,616.00 | \$447,531.13 | \$905,507.13 | \$2,719,926.93 | |



Active TIF/NIP'S 2019

| TIF District | Fund balances as of 12/31/2018 | 1Q 2019 | 2Q 2019 | 3Q 2019 | 2019 funds expended | Estimated balance of remaining commitments for 2019 | Wards |
|--------------------|--------------------------------------|-------------|--------------|--------------|------------------------|-----------------------------------------------------|----------------------------------------------------------------------------------------------------|
| 63rd & Ashland | \$339,214.96 | \$14,375.00 | \$105,225.00 | \$43,056.00 | \$162,656.00 | \$176,558.96 | 15 th (52.79%) 16 th (46.07%) |
| 47th / Halsted | \$217,442.86 | | · | | \$0.00 | \$217,442.86 | 3 rd (55.54%) 20 th (30.33%) 11 th (14.13%) |
| 47th & King | \$523,121.66 | | \$14,375.00 | \$71,392.00 | \$85,767.00 | \$437,354.66 | 3 rd Ward |
| 119th & Halsted | \$259,269.04 | | \$2,679.50 | \$14,375.00 | \$17,054.50 | \$242,214.54 | 34 th (96.08%) |
| 119th & I-57 | \$302,843.26 | | \$86,146.50 | \$28,750.00 | \$114,896.50 | \$187,946.76 | 34 th (98.70% |
| Bronzeville | \$542,364.27 | | \$40,250.00 | \$68,100.13 | \$108,350.13 | \$434,014.14 | 3 rd Ward |
| Englewood | \$965,206.12 | \$41,860.00 | \$104,190.00 | \$145,308.25 | \$291,358.25 | \$673,847.87 | 16 th (43.19%) 20 th (37.67%) 6 th (13.07%) |
| Midwest | \$418,261.12 | \$20,125.00 | \$28,750.00 | \$62,174.75 | \$111,049.75 | \$307,211.37 | 24 th (48.38%) 28 th (35.68%) 27 th (13.69%) |
| West Woodland | \$57,710.77 | | | \$14,375.00 | \$14,375.00 | \$43,335.77 | 20 th (99.58%) |
| TOTALS | \$5,141,475.97 | \$76,360.00 | \$381,616.00 | \$447,531.13 | \$905,507.13 | \$2,719,926.93 | |



DEPARTMENT OF PLANNING AND DEVELOPMENT CITY OF CHICAGO

MEMORANDUM

To: The Honorable Pat Dowell

Chairman, Committee on the Budget and Government Operations

From: Maurice D. Cox

Commissioner

Department of Planning and Development

CC: Tiffany Sostrin

Mayor's Office of Intergovernmental Affairs

Date: November 12, 2019

Re: Request for Information from Annual Appropriation Committee Hearing

ID#: 54-19, 54-21 Vacant Land

The attached information is in response to questions posed at our department's hearing on November 7, 2019 to discuss the proposed 2020 budget.

Aldermen Thompson and Dowell asked for list of vacant land by ward.

The requested information is contained in the attached document to this memo. Therefore, please refer to the attachment.

Note, DPD maintains a sortable list of city-owned properties in the 'City Owned Land System' (COLS). This database is available to the public here:

• https://www.chicago.gov/city/en/depts/dcd/supp info/city-owned land inventory.html

Because the database is regularly updated, we encourage aldermen and their staff to work from the above online version of the list, rather than a static spreadsheet.

As always, please let me know if you have any further questions.

| Property Identification Number | | | Building | | rd Community Area | Deed Status | Date Property Was Purchased | |
|------------------------------------------|--------------------------------------------|--------------------------------|----------|-----------------|----------------------------------------|----------------------------------|-----------------------------|---|
| 13-35-409-034-0000 17-07-222-024-0000 | 1852 N SPAULDING AVE 526 N PAULINA ST | Owned by City Owned by City | - | RS-3 RS-3 | 1 LOGAN SQUARE 1 WEST TOWN | Verified Unverified | 9/26/1994 | - |
| 13-36-408-028-0000 | 2428 W CORTLAND ST | Owned by City | Υ | RS-3 | 1 LOGAN SQUARE | Verified | 06/20/1897 | = |
| 13-36-402-010-0000 | 2637 W ARMITAGE AVE | Owned by City | - | B3-1 | 1 LOGAN SQUARE | Verified | 1/27/1976 | = |
| 13-36-428-031-0000 | 2622 W NORTH AVE | Owned by City | - | B3-2 | 1 WEST TOWN | Verified | 7/31/1981 | - |
| 17-06-222-019-0000 17-07-222-003-0000 | 1718 W ELLEN ST 535 N HERMITAGE AVE | Owned by City Owned by City | - | C1-2 C1-3 | 1 WEST TOWN 1 WEST TOWN | Unverified Verified | 2/8/2002 | - |
| 17-07-214-044-0000 | 1712 W OHIO ST | Owned by City | - | RS-3 | 1 WEST TOWN | Partially Verified | - | = |
| 14-32-317-007-0000 | 1324 W CONCORD PL | Owned by City | - | M3-3 | 2 WEST TOWN | Unverified | - | - |
| 14-33-422-054-0000 | 220 W NORTH AVE | Owned by City | - | PD 89 | 2 LINCOLN PARK | Unverified | - | = |
| 14-33-313-063-0000 | 1616 N BURLING ST 218 W NORTH AVE | Owned by City | - | RM-4.5 PD 89 | 2 LINCOLN PARK 2 LINCOLN PARK | Verified | 11/19/1982 | = |
| 14-33-422-055-0000 14-32-317-014-0000 | 1684 N THROOP ST | Owned by City Owned by City | - | M3-3 | 2 WEST TOWN | Unverified Partially Verified | 6/25/1991 | - |
| 14-32-311-008-0000 | 1685 N THROOP ST | Owned by City | - | M3-3 | 2 WEST TOWN | Partially Verified | 6/25/1991 | |
| 20-03-407-036-0000 | 4430 S VINCENNES AVE | Owned by City | - | RM-5 | 3 GRAND BOULEVARD | Unverified | - | - |
| 20-03-209-058-0000 | 4014 S VINCENNES AVE | Owned by City | - | RT-4 | 3 GRAND BOULEVARD | Unverified | - | - |
| 20-03-322-023-0000 20-03-400-017-0000 | 4636 S CALUMET AVE 417 E 43RD ST | Owned by City Owned by City | - | RM-5 B3-3 | 3 GRAND BOULEVARD 3 GRAND BOULEVARD | Unverified Unverified | - | - |
| 20-03-400-017-0000 | 435 E 43RD ST | Owned by City | - | B3-3 | 3 GRAND BOULEVARD | Verified | 3/25/1999 | - |
| 20-04-416-030-0000 | 4462 S WELLS ST | Owned by City | - | RS-3 | 3 FULLER PARK | Verified | 1/4/1972 | |
| 20-03-310-020-0000 | 4412 S CALUMET AVE | Owned by City | - | RM-5 | 3 GRAND BOULEVARD | Unverified | = | = |
| 20-03-314-019-0000 | 4512 S INDIANA AVE | Owned by City | - | RM-5 | 3 GRAND BOULEVARD | Unverified | = | = |
| 20-03-308-016-0000 20-03-302-019-0000 | 4404 S INDIANA AVE 4338 S INDIANA AVE | Owned by City Owned by City | - | RM-5 RM-5 | 3 GRAND BOULEVARD 3 GRAND BOULEVARD | Unverified Unverified | - | - |
| 20-03-303-024-0000 | 4342 S PRAIRIE AVE | Owned by City | - | RM-5 | 3 GRAND BOULEVARD | Unverified | - | - |
| 20-03-304-023-0000 | 4357 S PRAIRIE AVE | Owned by City | - | RM-5 | 3 GRAND BOULEVARD | Unverified | - | - |
| 20-03-424-001-0000 | 4635 S VINCENNES AVE | Owned by City | - | RM-5 | 3 GRAND BOULEVARD | Verified | 6/11/1974 | - |
| 20-03-418-052-0000 | 4556 S CHAMPLAIN AVE | Owned by City | - | RT-4 | 3 GRAND BOULEVARD | Unverified | Ē | = |
| 20-03-421-007-0000 17-34-322-019-0000 | 433 E 46TH ST 3831 S WABASH AVE | Owned by City Owned by City | - | RM-5 RM-5 | 3 GRAND BOULEVARD 3 DOUGLAS | Unverified Verified | 5/23/2006 | - |
| 20-03-304-003-0000 | 4309 S PRAIRIE AVE | Owned by City | - | B2-3 | 3 GRAND BOULEVARD | Verified | 3/22/1991 | |
| 20-09-219-037-0000 | 5032 S WELLS ST | Owned by City | - | B1-1 | 3 FULLER PARK | Verified | 8/11/2016 | |
| 17-34-321-026-0000 | 3812 S WABASH AVE | Owned by City | - | RM-5 | 3 DOUGLAS | Verified | 3/26/1991 | |
| 20-10-309-058-0000 20-09-219-046-0000 | 5436 S MICHIGAN AVE 240 W 51ST ST | Owned by City | - | RM-5 B1-1 | 3 WASHINGTON PARK 3 FULLER PARK | Verified Verified | 9/24/1999 5/16/2000 | |
| 20-09-219-044-0000 | 5052 S WELLS ST | Owned by City Owned by City | - | B1-1 | 3 FULLER PARK | Verified | 9/20/2000 | |
| 20-09-219-043-0000 | 5050 S WELLS ST | Owned by City | - | B1-1 | 3 FULLER PARK | Verified | 11/9/1989 | |
| 17-34-321-027-0000 | 3820 S WABASH AVE | Owned by City | - | RM-5 | 3 DOUGLAS | Verified | 3/26/1991 | |
| 20-03-109-022-0000 | 4055 S INDIANA AVE | Owned by City | - | RM-5 | 3 GRAND BOULEVARD | Verified | 5/24/1999 | |
| 20-10-311-008-0000 20-03-304-008-0000 | 5325 S INDIANA AVE 4319 S PRAIRIE AVE | Owned by City Owned by City | - | RM-5 RM-5 | 3 WASHINGTON PARK 3 GRAND BOULEVARD | Verified Verified | 1/17/2001 3/24/1982 | |
| 20-04-223-006-0000 | 4145 S WELLS ST | Owned by City | - | RS-3 | 3 FULLER PARK | Verified | 6/4/2004 | |
| 20-03-304-024-0000 | 321 E 43RD ST | Owned by City | - | RM-5 | 3 GRAND BOULEVARD | Verified | 3/19/1991 | |
| 20-10-303-023-0000 | 5252 S INDIANA AVE | Owned by City | - | RM-5 | 3 WASHINGTON PARK | Verified | 2/23/1998 | |
| 17-34-326-010-0000 | 3823 S GILES AVE | Owned by City | - | RM-5 | 3 DOUGLAS | Partially Verified | 10/20/1970 | - |
| 20-16-206-015-0000 20-16-207-025-0000 | 5529 S PERRY AVE 5613 S LAFAYETTE AVE | Owned by City Owned by City | - | RS-3 RS-3 | 3 WASHINGTON PARK 3 WASHINGTON PARK | Unverified Unverified | - | - |
| 20-16-207-037-0000 | 5645 S LAFAYETTE AVE | Owned by City | - | RS-3 | 3 WASHINGTON PARK | Unverified | - | - |
| 20-16-207-039-0000 | 5651 S LAFAYETTE AVE | Owned by City | - | RS-3 | 3 WASHINGTON PARK | Unverified | - | - |
| 20-16-207-041-0000 | 5657 S LAFAYETTE AVE | Owned by City | - | RS-3 | 3 WASHINGTON PARK | Unverified | - | - |
| 17-34-120-039-0000 | 3447 S INDIANA AVE | Owned by City | - | RS-3 | 3 DOUGLAS | Unverified | - | - |
| 20-04-407-043-0000 17-34-323-011-0000 | 4345 S SHIELDS AVE 3767 S MICHIGAN AVE | Owned by City Owned by City | - | RS-3 C1-3 | 3 FULLER PARK 3 DOUGLAS | Unverified Unverified | - | - |
| 20-03-407-016-0000 | 444 E 45TH ST | Owned by City | - | RM-5 | 3 GRAND BOULEVARD | Unverified | - | - |
| 17-34-309-050-0000 | 3663 S INDIANA AVE | Owned by City | - | RM-5 | 3 DOUGLAS | Unverified | - | - |
| 20-09-201-046-0000 | 4728 S PRINCETON AVE | Owned by City | - | RS-3 | 3 FULLER PARK | Unverified | - | - |
| 20-09-201-068-0000 | 4816 S PRINCETON AVE | Owned by City | - | RS-3 | 3 FULLER PARK | Unverified Unverified | = | - |
| 20-10-116-001-0000 20-10-116-017-0000 | 4901 S PRAIRIE AVE 4959 S PRAIRIE AVE | Owned by City Owned by City | - | RM-5 RM-5 | 3 GRAND BOULEVARD 3 GRAND BOULEVARD | Unverified | - | - |
| 20-10-121-032-0000 | 5042 S PRAIRIE AVE | Owned by City | - | C2-3 | 3 GRAND BOULEVARD | Verified | 1/30/1997 | = |
| 20-10-122-012-0000 | 5010 S CALUMET AVE | Owned by City | - | RM-5 | 3 GRAND BOULEVARD | Unverified | - | = |
| 20-10-310-006-0000 | 5323 S MICHIGAN AVE | Owned by City | - | RM-5 | 3 WASHINGTON PARK | Unverified | = | = |
| 20-09-212-014-0000 | 4903 S PRINCETON AVE 5035 S SHIELDS AVE | Owned by City | - | RS-3 | 3 FULLER PARK | Unverified | - | = |
| 20-09-218-015-0000 20-09-218-029-0000 | 5022 S PRINCETON AVE | Owned by City Owned by City | - | RS-3 RS-3 | 3 FULLER PARK 3 FULLER PARK | Unverified Unverified | - | - |
| 20-09-218-030-0000 | 5026 S PRINCETON AVE | Owned by City | - | RS-3 | 3 FULLER PARK | Unverified | Ē | = |
| 20-09-218-035-0000 | 5036 S PRINCETON AVE | Owned by City | - | RS-3 | 3 FULLER PARK | Unverified | = | = |
| 20-09-417-042-0000 | 5312 S WELLS ST | Owned by City | - | RS-3 | 3 FULLER PARK | Unverified | = | = |
| 20-09-417-055-0000 20-10-311-035-0000 | 5352 S WELLS ST 5355 S INDIANA AVE | Owned by City Owned by City | - | RS-3 RM-5 | 3 FULLER PARK 3 WASHINGTON PARK | Unverified Unverified | - | - |
| 20-10-311-035-0000 | 5115 S WABASH AVE | Owned by City | _ | RT-4 | 3 WASHINGTON PARK 3 WASHINGTON PARK | Unverified | - | - |
| 20-09-422-089-0000 | 5419 S FEDERAL ST | Owned by City | - | RS-3 | 3 WASHINGTON PARK | Unverified | - | - |
| 20-10-302-034-0000 | 5168 S INDIANA AVE | Owned by City | - | RM-5 | 3 WASHINGTON PARK | Unverified | - | - |
| 20-10-303-018-0000 | 5232 S INDIANA AVE | Owned by City | - | RM-5 | 3 WASHINGTON PARK | Unverified | - | - |
| 20-10-315-001-0000 20-10-304-014-0000 | 5401 S PRAIRIE AVE 5118 S PRAIRIE AVE | Owned by City Owned by City | - | RS-3 B3-3 | 3 WASHINGTON PARK 3 WASHINGTON PARK | Unverified Unverified | - | - |
| 20-10-304-029-0000 | 5229 S INDIANA AVE | Owned by City | - | RM-5 | 3 WASHINGTON PARK | Unverified | - | - |
| 20-10-304-040-0000 | 5214 S PRAIRIE AVE | Owned by City | - | RM-5 | 3 WASHINGTON PARK | Unverified | - | - |
| 20-10-305-023-0000 | 5156 S CALUMET AVE | Owned by City | - | RM-5 | 3 WASHINGTON PARK | Unverified | - | - |
| 20-10-312-023-0000 20-03-322-008-0000 | 5330 S CALUMET AVE | Owned by City | - | RM-5 | 3 WASHINGTON PARK | Verified | 2/3/1975 | - |
| 20-03-322-013-0000 | 4625 S PRAIRIE AVE 4641 S PRAIRIE AVE | Owned by City Owned by City | - | RM-5 RM-5 | 3 GRAND BOULEVARD 3 GRAND BOULEVARD | Unverified Unverified | - | - |
| 20-09-202-034-0000 | 4803 S PRINCETON AVE | Owned by City | - | RS-3 | 3 FULLER PARK | Unverified | - | - |
| 20-03-422-016-0000 | 416 E 47TH ST | Owned by City | - | B3-3 | 3 GRAND BOULEVARD | Unverified | ē | = |
| 20-10-302-026-0000 | 5144 S INDIANA AVE | Owned by City | - | RM-5 | 3 WASHINGTON PARK | Verified | 8/30/2000 | |
| 20-04-205-002-0000 | 3942 S FEDERAL ST | Owned by City | - | PD 1143 | 3 GRAND BOULEVARD | Verified Verified | 1/12/1995 | |
| 20-04-417-023-0000 20-09-219-050-0000 | 4446 S WENTWORTH AVE 234 W 51ST ST | Owned by City Owned by City | - | B3-1 B1-1 | 3 FULLER PARK 3 FULLER PARK | Verified Verified | 4/13/1998 2/5/2000 | |
| 20-09-219-038-0000 | 5036 S WELLS ST | Owned by City | - | B1-1 | 3 FULLER PARK | Verified | 8/21/1974 | |
| 20-10-122-010-0000 | 5002 S CALUMET AVE | Owned by City | - | RM-5 | 3 GRAND BOULEVARD | Verified | 4/23/1990 | |
| 20-09-218-006-0000 | 5013 S SHIELDS AVE | Owned by City | - | RS-3 | 3 FULLER PARK | Verified | 1/5/1999 | |
| 20-03-423-022-0000 | 541 E 46TH ST | Owned by City | - | RT-4 | 3 GRAND BOULEVARD | Verified Verified | 2/3/1975 | |
| 20-04-414-011-0000 20-10-222-004-0000 | 4430 S SHIELDS AVE 419 E 50TH ST | Owned by City Owned by City | - | RS-3 RM-5 | 3 FULLER PARK 3 GRAND BOULEVARD | Verified Unverified | 10/14/1998 | - |
| 20-03-421-029-0000 | 436 E 46TH PL | Owned by City | - | RM-5 | 3 GRAND BOULEVARD | Partially Verified | - | - |
| 20-03-501-013-6001 | 201 E 40TH ST | Owned by City | - | RM-5 | 3 GRAND BOULEVARD | Verified | 9/3/1986 | - |
| 20-16-202-085-0000 | 5648 S WELLS ST | Owned by City | - | RS-3 | 3 ENGLEWOOD | Unverified | ÷ | = |
| 20-16-204-015-0000 20-16-204-053-0000 | 5613 S WENTWORTH AVE 5628 S LA SALLE ST | Owned by City Owned by City | - | B3-1 RS-3 | 3 ENGLEWOOD 3 ENGLEWOOD | Unverified Unverified | = | - |
| 20-16-204-053-0000 | 5527 S LAFAYETTE AVE | Owned by City | - | RS-3 | 3 WASHINGTON PARK | Unverified | - | - |
| | · · · · · · · · · · · · · · · · · · · | | | | | | | |

| 20-16-207-040-0000 | 5657 S LAFAYETTE AVE | Owned by City - | RS-3 | 3 WASHINGTON PARK | Unverified | - |
|--------------------------------------------------------------------------------------------------------------------------------------------------------------------------------------------------------------------------------------------------------------------------------------------------------------------------------------------------------------------------------------------------------------------------------------------------------------------------------------------------------------------------------------------------------------------------------------------------------------------------------------------------------------------------------------------------------------------------------------------------------------------------------------------------------------------------------------------------------------------------------------------------------------------------------------------------------------------------------------------------------------------------------------------------------------------------------------------------------------------------------------------------------------------------------------------------------------------------------------------------------------------------------------------------------------------------------------------------------------------------------------------------------------------------------------------------------------------------------------------------------------------------------------------------------------------------------------------------------------------------------------------------------------------------------------------------------------------------------------------------------------------------------------------------------------------------------------------------------------------------------------------------------------------------------------------------------------------------------------------------------------------------------------------------------------------------------------------------------------------------------|---------------------------------------------------------------------------------------------------------------------------------------------------------------------------------------------------------------------------------------------------------------------------------------------------------------------------------------------------------------------------------------------------------------------------------------------------------------------------------------------------------------------------------------------------------------------------------------------------------------------------------------------------------------------------------------------------------------------------------------------------------------------------------------------------------------------------------------------------------------------------------------------------------------------------------------------------------------------------------------------------------------------------------------------------------------------------------------------------------------------------------------------------------------------------------------------------------------------------------------------------------------------------------------------------------------------------------------------------------------------------------------------------------------------------------------------------------------------------------------------------------------------------------------------------------------------------------------------------------------------------------------------------------------------------------------------------------------------------------------------------------|--------------------------------------------------------------------------------------------------------------------------------------------------------------------------------------------------------------------------------------------------------------------------------------------------------------------------------------------------------------------------------------------------------------------------------------------------------------------------------------------------------------------------------------------------------------------------------------------------------------------------------------------------------------------------------------------------------------------------------------------------------------------------------------------------------------------------------------------------------------------------------------------------------------------------------------------------------------------------------------------------------------------------------------------------------------------------------------------------------------------------------------------------------------------------------------------------------------------------------------------------------------------------------------------------------------------------------------------------------------------------------------------------------------------------------------------------------------------------------------------------------------------------------------------------------------------------------------------------------------------------------------------------------------------------------------------------------------------------------------------------------------------------------------------------------------------------------------------------------------------------------------------------------------------------------------------------------------------------------------------------------------------------------------------------------------------------------------------------------------------------------|--------------------------------------------------------------------------------------------------------------------------------------------------------------------------------------------------------------|--------------------------------------------------------------------------------------------------------------------------------------------------------------------------------------------------------------------------------------------------------------------------------------------------------------------------------------------------------------------------------------------------------------------------------------------------------------------------------------------------------------------------------------------------------------------------------------------------------------------------------------------------------------------------------------------------------------------------------------------------------------------------------------------------------------------------------------------------------------------------------------------------------------------------------------------------------------------------------------------------------------------------------------------------------------------------------------------------------------------------------------------------------------------------------------------------------------------------------------------------------------------------------------------------------------------------------------------------------------------------------------------------------------------------------------------------------------------------------------------------------------------------------------------------------------------------------------------------------------------------------------------------------------------------------------------------------------------------------------------------------------------------------------------------------------------------------------------------------------------------------------------------------------------------------------------------------------------------------------------------------------------------------------------------------------------------------------------------------------------------------|----------------------------------------------------------------------------------------------------------------------------------------------------------------------------------------------------------------------------------------------------------------------------------------------------------------------------------------------------------------------------------------------------------------------------------------------------------------------------------------------------------------------------------------------------------------------------------------------------------------------------------------------------------------------------------------------------------------------------------------------------------------------------------------------------------------------------------------------------------------------------------------------------------------------------------------------------------------------------------------------------------------------------------------------------------------------------------------------------------------------------------------------------------------------------------------------------------------------------------------------------------------------------------------------------------------------------------------------------------------------------------------------------------------------------------------------------------------------------------------------------------------------------------------------------------------------------------------------------------------------------------------------------------------------------------------------------------------------------------------------------------------------------------------------------------------------------------------------------------------------------------------------------------------------------------------------------------------------------------------------------------------------------------------------------------------------------------------------------------------------------------------------------------------------------------------------------------------------------------------------------------------------------------------------------------------------------------------------------------------------------------------------------------------------------------------------------------------------------------|---------------------------|
| 20-03-103-038-0000 20-03-109-001-0000 | 3929 S INDIANA AVE 4005 S INDIANA AVE | Owned by City - Owned by City - | RM-5 RM-5 | 3 GRAND BOULEVARD 3 GRAND BOULEVARD | Unverified Unverified | - |
| 20-03-103-001-0000 | 433 E 42ND PL | Owned by City - | RM-5 | 3 GRAND BOULEVARD | Unverified | |
| 20-03-222-017-0000 | 437 E 42ND PL | Owned by City - | RM-5 | 3 GRAND BOULEVARD | Unverified | _ |
| 20-03-222-031-0000 | 4236 S VINCENNES AVE | Owned by City - | RM-5 | 3 GRAND BOULEVARD | Unverified | _ |
| 17-34-306-017-0000 | 19 E 36TH PL | Owned by City - | RM-5 | 3 DOUGLAS | Unverified | |
| 17-34-306-018-0000 | 21 E 36TH PL | Owned by City - | RM-5 | 3 DOUGLAS | Unverified | |
| 20-03-401-045-0000 | 4356 S FORRESTVILLE AVE | Owned by City - | RT-4 | 3 GRAND BOULEVARD | Unverified | |
| 20-09-201-015-0000 | 4723 S SHIELDS AVE | Owned by City - | RS-3 | 3 FULLER PARK | Unverified | |
| 20-09-201-051-0000 | 4742 S PRINCETON AVE | Owned by City - | RS-3 | 3 FULLER PARK | Unverified | |
| 20-10-200-013-0000 | 449 E 47TH ST | Owned by City - | B1-5 | 3 GRAND BOULEVARD | Unverified | - |
| 20-10-201-002-0000 | 4713 S VINCENNES AVE | Owned by City - | RM-5 | 3 GRAND BOULEVARD | Unverified | - |
| 20-10-202-010-0000 | 4741 S FORRESTVILLE AVE | Owned by City - | RM-5 | 3 GRAND BOULEVARD | Unverified | |
| 20-09-401-003-0000 20-09-410-015-0000 | 323 W 51ST PL 5235 S PRINCETON AVE | Owned by City - | RS-3 RS-3 | 3 FULLER PARK | Unverified | - |
| 20-09-416-022-0000 | 5403 S SHIELDS AVE | Owned by City - Owned by City - | RS-3 | 3 FULLER PARK 3 FULLER PARK | Unverified Unverified | - |
| 20-10-310-047-0000 | 5402 S INDIANA AVE | Owned by City - | RM-5 | 3 WASHINGTON PARK | Unverified | |
| 20-10-311-001-0000 | 201 E 53RD ST | Owned by City - | RM-5 | 3 WASHINGTON PARK | Unverified | |
| 20-09-218-003-0000 | 5007 S SHIELDS AVE | Owned by City - | RS-3 | 3 FULLER PARK | Unverified | _ |
| 20-09-218-016-0000 | 5037 S SHIELDS AVE | Owned by City - | RS-3 | 3 FULLER PARK | Unverified | _ |
| 20-10-110-010-0000 | 4831 S PRAIRIE AVE | Owned by City - | RM-5 | 3 GRAND BOULEVARD | Unverified | |
| 20-10-110-023-0000 | 4832 S CALUMET AVE | Owned by City - | RM-5 | 3 GRAND BOULEVARD | Unverified | |
| 20-10-100-015-0000 | 4747 S STATE ST | Owned by City - | B3-2 | 3 GRAND BOULEVARD | Unverified | |
| 20-10-302-037-0000 | 5168 S INDIANA AVE | Owned by City - | RM-5 | 3 WASHINGTON PARK | Unverified | |
| 20-10-302-039-0000 | 5111 S MICHIGAN AVE | Owned by City - | B3-3 | 3 WASHINGTON PARK | Unverified | |
| 20-10-303-014-0000 | 5222 S INDIANA AVE | Owned by City - | RM-5 | 3 WASHINGTON PARK | Unverified | - |
| 20-10-304-031-0000 | 5241 S INDIANA AVE | Owned by City - | RM-5 | 3 WASHINGTON PARK | Unverified | - |
| 20-10-304-039-0000 20-10-305-028-0000 | 5208 S PRAIRIE AVE | Owned by City - | RM-5 | 3 WASHINGTON PARK 3 WASHINGTON PARK | Unverified | |
| | 5231 S PRAIRIE AVE | Owned by City - | RM-5 RT-4 | 3 GRAND BOULEVARD | Unverified | |
| 20-10-119-003-0000 20-10-121-033-0000 | 5009 S WABASH AVE 5044 S PRAIRIE AVE | Owned by City - Owned by City - | C2-3 | 3 GRAND BOULEVARD | Partially Verified Verified | 10/7/1987 - |
| 20-03-318-009-0000 | 4649 S STATE ST | Owned by City - | C1-2 | 3 GRAND BOULEVARD | Unverified | 10/7/1387 |
| 20-03-209-057-0000 | 4010 S VINCENNES AVE | Owned by City - | RT-4 | 3 GRAND BOULEVARD | Unverified | |
| 20-03-122-020-0000 | 4241 S PRAIRIE AVE | Owned by City - | RM-5 | 3 GRAND BOULEVARD | Unverified | _ |
| 20-03-323-005-0000 | 4621 S CALUMET AVE | Owned by City - | RM-5 | 3 GRAND BOULEVARD | Unverified | _ |
| 20-04-205-004-0000 | 3900 S FEDERAL ST | Owned by City - | PD 1143 | 3 GRAND BOULEVARD | Verified | 7/3/1992 - |
| 20-04-222-063-0000 | 4232 S WELLS ST | Owned by City - | RS-3 | 3 FULLER PARK | Unverified | |
| 20-04-222-066-0000 | 4240 S WELLS ST | Owned by City - | RS-3 | 3 FULLER PARK | Unverified | |
| 20-16-206-074-0000 | 5622 S LAFAYETTE AVE | Owned by City - | RS-3 | 3 WASHINGTON PARK | Verified | 5/24/1990 - |
| 17-34-322-012-0000 | 3809 S WABASH AVE | Owned by City - | RM-5 | 3 DOUGLAS | Verified | 8/4/1971 - |
| 20-03-305-028-0000 | 4334 S DR MARTIN LUTHER KING JR DR | Owned by City - | RM-5 | 3 GRAND BOULEVARD | Unverified | |
| 20-03-305-033-0000 | 4346 S DR MARTIN LUTHER KING JR DR | Owned by City - | RM-5 | 3 GRAND BOULEVARD | Verified | 1/19/1994 - |
| 20-03-314-020-0000 | 4514 S INDIANA AVE | Owned by City - | RM-5 | 3 GRAND BOULEVARD | Unverified | - |
| 20-03-304-011-0000 | 4325 S PRAIRIE AVE | Owned by City - | RM-5 | 3 GRAND BOULEVARD | Unverified | |
| 17-34-310-092-0000 | 3632 S GILES AVE | Owned by City - | RM-5 | 3 DOUGLAS | Verified | 12/2/1983 - |
| 17-34-313-001-0000 | 3720 S STATE ST 5020 S WELLS ST | Owned by City - Owned by City - | PD 897 | 3 DOUGLAS 3 FULLER PARK | Verified | 10/26/2007 - |
| 20-09-219-032-0000 20-03-101-009-0000 | 3921 S WABASH AVE | Owned by City - Owned by City - | B1-1 RM-6 | 3 GRAND BOULEVARD | Verified Verified | 2/5/2002 - 12/1/1986 - |
| 20-03-304-004-0000 | 4311 S PRAIRIE AVE | | | 3 GRAND BOOLLVARD | | 7/11/1979 - |
| | | | RM-5 | 3 GRAND BOLLLEVARD | | |
| | | Owned by City - Owned by City - | RM-5 RM-5 | 3 GRAND BOULEVARD 3 GRAND BOULEVARD | Verified Partially Verified | |
| 20-03-123-018-0000 | 4247 S CALUMET AVE | Owned by City - | RM-5 | 3 GRAND BOULEVARD | Partially Verified | |
| | | Owned by City - Owned by City - | | | | |
| 20-03-123-018-0000 20-03-303-019-0000 | 4247 S CALUMET AVE 4322 S PRAIRIE AVE | Owned by City - Owned by City - Owned by City - | RM-5 RM-5 | 3 GRAND BOULEVARD 3 GRAND BOULEVARD | Partially Verified Partially Verified | |
| 20-03-123-018-0000 20-03-303-019-0000 20-16-200-018-0000 | 4247 S CALUMET AVE 4322 S PRAIRIE AVE 344 W 56TH PL | Owned by City - Owned by City - Owned by City - | RM-5 RM-5 RS-3 | 3 GRAND BOULEVARD 3 GRAND BOULEVARD 3 ENGLEWOOD | Partially Verified Partially Verified Unverified | |
| 20-03-123-018-0000 20-03-303-019-0000 20-16-200-018-0000 20-16-206-054-0000 | 4247 S CALUMET AVE 4322 S PRAIRIE AVE 344 W 56TH PL 5526 S LAFAYETTE AVE | Owned by City - Owned by City - Owned by City - Owned by City - | RM-5 RM-5 RS-3 RS-3 | 3 GRAND BOULEVARD 3 GRAND BOULEVARD 3 ENGLEWOOD 3 WASHINGTON PARK | Partially Verified Partially Verified Unverified Unverified | |
| 20-03-123-018-0000 20-03-303-019-0000 20-16-200-018-0000 20-16-206-054-0000 20-04-201-017-0000 | 4247 S CALUMET AVE 4322 S PRAIRIE AVE 344 W 56TH PL 5526 S LAFAYETTE AVE 3940 S WELLS ST | Owned by City - | RM-5 RM-5 RS-3 RS-3 RT-4 | 3 GRAND BOULEVARD 3 GRAND BOULEVARD 3 ENGLEWOOD 3 WASHINGTON PARK 3 FULLER PARK | Partially Verified Partially Verified Unverified Unverified Verified | |
| 20-03-123-018-0000 20-03-303-019-0000 20-16-200-018-0000 20-16-206-054-0000 20-04-201-017-0000 20-03-104-005-0000 20-03-407-037-0000 17-34-306-022-0000 | 4247 S CALUMET AVE 4322 S PRAIRIE AVE 344 W 56TH PL 5526 S LAFAYETTE AVE 3940 S WELLS ST 307 E PERSHING RD 4436 S VINCENNES AVE 29 E 36TH PL | Owned by City - | RM-5 RM-5 RS-3 RS-3 RT-4 B3-3 RM-5 RM-5 | 3 GRAND BOULEVARD 3 GRAND BOULEVARD 3 ENGLEWOOD 3 WASHINGTON PARK 3 FULLER PARK 3 GRAND BOULEVARD 3 GRAND BOULEVARD 3 DOUGLAS | Partially Verified Partially Verified Unverified Unverified Verified Unverified Unverified Unverified Unverified | |
| 20-03-123-018-0000 20-03-303-019-0000 20-16-200-018-0000 20-16-206-054-0000 20-04-201-017-0000 20-03-104-006-0000 20-03-407-037-0000 17-34-306-022-0000 17-34-306-033-0000 | 4247 S CALUMET AVE 4322 S PRAIRIE AVE 344 W 56TH PL 5526 S LAFAYETTE AVE 3940 S WELLS ST 307 E PERSHING RD 4436 S VINCENNES AVE 29 E 36TH PL 3656 S WABASH AVE | Owned by City | RM-5 RM-5 RS-3 RS-3 RT-4 B3-3 RM-5 RM-5 | 3 GRAND BOULEVARD 3 GRAND BOULEVARD 3 ENGLEWOOD 3 WASHINGTON PARK 3 FULLER PARK 3 GRAND BOULEVARD 3 GRAND BOULEVARD 3 DOUGLAS 3 DOUGLAS | Partially Verified Partially Verified Unverified Unverified Verified Unverified Unverified Unverified Unverified | |
| 20-03-123-018-0000 20-03-303-019-0000 20-16-200-018-0000 20-16-206-054-0000 20-04-201-017-0000 20-03-104-006-0000 20-03-407-037-0000 17-34-306-022-0000 17-34-306-033-0000 17-34-306-033-0000 | 4247 S CALUMET AVE 4322 S PRAIRIE AVE 434 W 56TH PL 5526 S LAFAYETTE AVE 3940 S WELLS ST 307 E PERSHING RD 4436 S VINCENNES AVE 29 E 36TH PL 3656 S WABASH AVE 3660 S WABASH AVE | Owned by City | RM-5 RM-5 RS-3 RS-3 RT-4 B3-3 RM-5 RM-5 | 3 GRAND BOULEVARD 3 GRAND BOULEVARD 3 ENGLEWOOD 3 WASHINGTON PARK 3 FULLER PARK 3 GRAND BOULEVARD 3 GRAND BOULEVARD 3 DOUGLAS 3 DOUGLAS 3 DOUGLAS | Partially Verified Partially Verified Unverified Verified Unverified Unverified Unverified Unverified Unverified Unverified Unverified Unverified | |
| 20-03-123-018-0000 20-03-303-019-0000 20-16-200-018-0000 20-16-206-054-0000 20-04-201-017-0000 20-03-104-006-0000 20-03-407-037-0000 17-34-306-032-0000 17-34-306-035-0000 17-34-306-035-0000 17-34-306-035-0000 | 4247 S CALUMET AVE 4322 S PRAIRIE AVE 344 W 56TH PL 5526 S LAFAYETTE AVE 3940 S WELLS ST 307 E PERSHING RD 4436 S VINCENNES AVE 29 E 36TH PL 3656 S WABASH AVE 3666 S WABASH AVE | Owned by City | RM-5 RM-5 RS-3 RS-3 RT-4 B3-3 RM-5 RM-5 RM-5 | 3 GRAND BOULEVARD 3 GRAND BOULEVARD 3 ENGLEWOOD 3 WASHINGTON PARK 3 FULLER PARK 3 GRAND BOULEVARD 3 GRAND BOULEVARD 3 DOUGLAS 3 DOUGLAS 3 DOUGLAS 3 DOUGLAS | Partially Verified Partially Verified Unverified Unverified Verified Unverified Unverified Unverified Unverified Unverified Unverified Unverified Unverified Unverified | |
| 20-03-123-018-0000 20-03-03-019-0000 20-16-200-018-0000 20-16-206-054-0000 20-04-201-017-0000 20-03-104-006-0000 20-03-407-037-0000 17-34-306-032-0000 17-34-306-033-0000 17-34-306-035-0000 17-34-306-046-0000 17-34-306-046 | 4247 S CALUMET AVE 4322 S PRAIRIE AVE 344 W 56TH PL 5526 S LAFAYETTE AVE 3940 S WELLS ST 307 E PERSHING RD 4436 S VINCENNES AVE 29 E 36TH PL 3656 S WABASH AVE 3660 S WABASH AVE 3666 S WABASH AVE 10 E 37TH ST | Owned by City | RM-5 RM-5 RS-3 RS-3 RT-4 B3-3 RM-5 RM-5 RM-5 RM-5 | 3 GRAND BOULEVARD 3 GRAND BOULEVARD 3 ENGLEWOOD 3 WASHINGTON PARK 3 FULLER PARK 3 GRAND BOULEVARD 3 GRAND BOULEVARD 3 DOUGLAS 3 DOUGLAS 3 DOUGLAS 3 DOUGLAS 3 DOUGLAS 3 DOUGLAS | Partially Verified Partially Verified Unverified Unverified Verified Unverified | |
| 20-03-123-018-0000 20-03-303-019-0000 20-16-200-018-0000 20-16-206-054-0000 20-04-201-017-0000 20-03-104-006-0000 20-03-407-037-0000 17-34-306-022-0000 17-34-306-033-0000 17-34-306-035-0000 17-34-306-045-0000 17-34-306-045-0000 17-34-309-044-0000 | 4247 S CALUMET AVE 4322 S PRAIRIE AVE 4344 W 56TH PL 5526 S LAFAYETTE AVE 3940 S WELLS ST 307 E PERSHING RD 4436 S VINCENNES AVE 29 E 36TH PL 3656 S WABASH AVE 3660 S WABASH AVE 3660 S WABASH AVE 10 E 37TH ST 3651 S INDIANA AVE | Owned by City | RM-5 RM-5 RS-3 RS-3 RT-4 B3-3 RM-5 RM-5 RM-5 RM-5 RM-5 | 3 GRAND BOULEVARD 3 GRAND BOULEVARD 3 GRAND BOULEVARD 3 WASHINGTON PARK 3 FULLER PARK 3 GRAND BOULEVARD 3 GRAND BOULEVARD 3 DOUGLAS | Partially Verified Partially Verified Unverified Unverified Verified Unverified | |
| 20-03-123-018-0000 20-03-303-019-0000 20-16-200-018-0000 20-16-206-054-0000 20-04-201-017-0000 20-03-407-037-0000 17-34-306-022-0000 17-34-306-033-0000 17-34-306-035-0000 17-34-306-039-0000 17-34-306-046-0000 17-34-306-046-0000 20-04-403-005-0000 | 4247 S CALUMET AVE 4322 S PRAIRIE AVE 344 W 56Th PL 5526 S LAFAYETTE AVE 3940 S WELLS ST 307 E PERSHING RD 4436 S VINCENNES AVE 29 E 36TH PL 3656 S WABASH AVE 3660 S WABASH AVE 3666 S WABASH AVE 10 E 37TH ST 3651 S INDIANA AVE 215 W 43RD ST | Owned by City | RM-5 RM-5 RS-3 RS-3 RT-4 B3-3 RM-5 RM-5 RM-5 RM-5 C2-3 RM-5 C2-3 RM-5 B3-1 | 3 GRAND BOULEVARD 3 GRAND BOULEVARD 3 ENGLEWOOD 3 WASHINGTON PARK 3 FULLER PARK 3 GRAND BOULEVARD 3 GRAND BOULEVARD 3 DOUGLAS | Partially Verified Partially Verified Unverified Unverified Verified Unverified | |
| 20-03-123-018-0000 20-03-03-019-0000 20-16-200-018-0000 20-16-206-054-0000 20-04-201-017-0000 20-03-104-006-0000 20-03-407-037-0000 17-34-306-032-0000 17-34-306-035-0000 17-34-306-035-0000 17-34-306-046-0000 17-34-306-046-0000 20-04-403-005-0000 20-04-403-005-0000 | 4247 S CALUMET AVE 4322 S PRAIRIE AVE 344 W 56TH PI 5526 S LAFAYETTE AVE 3940 S WELLS ST 307 E PERSHING RD 4436 S VINCENNES AVE 29 E 36TH PL 3656 S WABASH AVE 3660 S WABASH AVE 3660 S WABASH AVE 10 E 37TH ST 3651 S INDIANA AVE 215 W 43RD ST 4319 S WELLS ST | Owned by City | RM-5 RM-5 RS-3 RS-3 RT-4 B3-3 RM-5 RM-5 RM-5 RM-5 RM-5 | 3 GRAND BOULEVARD 3 GRAND BOULEVARD 3 ENGLEWOOD 3 WASHINGTON PARK 3 FULLER PARK 3 GRAND BOULEVARD 3 GRAND BOULEVARD 3 DOUGLAS 3 TULLER PARK 3 FULLER PARK | Partially Verified Partially Verified Unverified Unverified Verified Unverified Unverified Unverified Unverified Unverified Unverified Unverified Unverified Unverified Unverified Unverified Unverified Unverified Unverified Unverified Unverified Unverified Unverified Unverified Unverified Unverified Unverified Unverified Unverified Unverified Unverified Unverified Unverified Unverified Unverified Unverified Unverified Unverified Unverified Unverified Unverified Unverified Unverified Unverified Unverified Unverified Unverified Unverified Unverified Unverified Unverified Unverified Unverified Unverified Unverified Unverified Unverified Unverified Unverified Unverified Unverified Unverified Unverified Unverified Unverified Unverified Unverified Unverified Unverified Unverified Unverified Unverified Unverified Unverified Unverified Unverified Unverified Unverified Unverified Unverified Unverified Unverified Unverified Unverified Unverified Unverified Unverified Unverified Unverified Unverified Unverified Unverified Unverified Unverified Unverified Unverified Unverified Unverified Unverified Unverified Unverified Unverified Unverified Unverified Unverified Unverified Unverified Unverified Unverified Unverified Unverified Unverified Unverified Unverified Unverified Unverified Unverified Unverified Unverified Unverified Unverified Unverified Unverified Unverified Unverified Unverified Unverified Unverified Unverified Unverified Unverified Unverified Unverified Unverified Unverified Unverified Unverified Unverified Unverified Unverified Unverified Unverified Unverified Unverified Unverified Unverified Unverified Unverified Unverified Unverified Unverified Unverified Unverified Unverified Unverified Unverified Unverified Unverified Unverified Unverified Unverified Unverified Unverified Unverified Unverified Unverified Unverified Unverified Unverified Unve | |
| 20-03-123-018-0000 20-03-303-019-0000 20-16-200-018-0000 20-16-206-054-0000 20-04-201-017-0000 20-03-104-006-0000 20-03-407-037-0000 17-34-306-032-0000 17-34-306-035-0000 17-34-306-046-0000 17-34-306-039-0000 17-34-309-040-0000 20-04-403-005-00000 20-04-403-008-0000 20-04-403-008-0000 | 4247 S CALUMET AVE 4322 S PRAIRIE AVE 4344 W 56TH PL 5526 S LAFAYETTE AVE 3940 S WELLS ST 307 E PERSHING RD 4436 S VINCENNES AVE 29 E 36TH PL 3666 S WABASH AVE 3660 S WABASH AVE 10 E 37TH ST 3651 S INDIANA AVE 215 W 43RD ST 4319 S WELLS ST 542 E 44TH PL | Owned by City | RM-5 RM-5 RS-3 RS-3 RT-4 B3-3 RM-5 RM-5 RM-5 RM-5 RM-5 RM-5 RM-5 RM-5 | 3 GRAND BOULEVARD 3 GRAND BOULEVARD 3 GRAND BOULEVARD 3 WASHINGTON PARK 3 FULLER PARK 3 GRAND BOULEVARD 3 GRAND BOULEVARD 3 DOUGLAS 3 FULLER PARK 3 FULLER PARK 3 GRAND BOULEVARD | Partially Verified Partially Verified Unverified Partially Verified Partially Verified | |
| 20-03-123-018-0000 20-03-03-019-0000 20-16-200-018-0000 20-16-206-054-0000 20-04-201-017-0000 20-03-104-006-0000 20-03-407-037-0000 17-34-306-032-0000 17-34-306-035-0000 17-34-306-035-0000 17-34-306-046-0000 17-34-306-046-0000 20-04-403-005-0000 20-04-403-005-0000 | 4247 S CALUMET AVE 4322 S PRAIRIE AVE 344 W 56TH PI 5526 S LAFAYETTE AVE 3940 S WELLS ST 307 E PERSHING RD 4436 S VINCENNES AVE 29 E 36TH PL 3656 S WABASH AVE 3660 S WABASH AVE 3660 S WABASH AVE 10 E 37TH ST 3651 S INDIANA AVE 215 W 43RD ST 4319 S WELLS ST | Owned by City | RM-5 RM-5 RS-3 RS-3 RT-4 B3-3 RM-5 RM-5 RM-5 RM-5 RM-5 RM-5 RM-5 B3-1 RS-3 | 3 GRAND BOULEVARD 3 GRAND BOULEVARD 3 ENGLEWOOD 3 WASHINGTON PARK 3 FULLER PARK 3 GRAND BOULEVARD 3 GRAND BOULEVARD 3 DOUGLAS 3 TULLER PARK 3 FULLER PARK | Partially Verified Partially Verified Unverified Unverified Verified Unverified Unverified Unverified Unverified Unverified Unverified Unverified Unverified Unverified Unverified Unverified Unverified Unverified Unverified Unverified Unverified Unverified Unverified Unverified Unverified Unverified Unverified Unverified Unverified Unverified Unverified Unverified Unverified Unverified Unverified Unverified Unverified Unverified Unverified Unverified Unverified Unverified Unverified Unverified Unverified Unverified Unverified Unverified Unverified Unverified Unverified Unverified Unverified Unverified Unverified Unverified Unverified Unverified Unverified Unverified Unverified Unverified Unverified Unverified Unverified Unverified Unverified Unverified Unverified Unverified Unverified Unverified Unverified Unverified Unverified Unverified Unverified Unverified Unverified Unverified Unverified Unverified Unverified Unverified Unverified Unverified Unverified Unverified Unverified Unverified Unverified Unverified Unverified Unverified Unverified Unverified Unverified Unverified Unverified Unverified Unverified Unverified Unverified Unverified Unverified Unverified Unverified Unverified Unverified Unverified Unverified Unverified Unverified Unverified Unverified Unverified Unverified Unverified Unverified Unverified Unverified Unverified Unverified Unverified Unverified Unverified Unverified Unverified Unverified Unverified Unverified Unverified Unverified Unverified Unverified Unverified Unverified Unverified Unverified Unverified Unverified Unverified Unverified Unverified Unverified Unverified Unverified Unverified Unverified Unverified Unverified Unverified Unverified Unverified Unverified Unverified Unverified Unverified Unverified Unverified Unverified Unverified Unverified Unverified Unverified Unverified Unverified Unverified Unverified Unve | |
| 20-03-123-018-0000 20-03-303-019-0000 20-16-200-018-0000 20-16-206-054-0000 20-04-201-017-0000 20-03-407-037-0000 17-34-306-022-0000 17-34-306-035-0000 17-34-306-035-0000 17-34-306-039-0000 17-34-306-04000 17-34-306-04000 20-04-403-005-0000 20-04-403-005-0000 20-04-403-005-0000 20-03-408-027-0000 20-03-208-027-0000 | 4247 S CALUMET AVE 4322 S PRAIRIE AVE 4344 W 56TH PL 5526 S LAFAYETTE AVE 3940 S WELLS ST 307 E PERSHING RD 4436 S VINCENNES AVE 29 E 36TH PL 3656 S WABASH AVE 3666 S WABASH AVE 3666 S WABASH AVE 10 E 37TH ST 3651 S INDIANA AVE 215 W 43RD ST 4319 S WELLS ST 542 E 44TH PL 4734 S PRINCETON AVE | Owned by City | RM-5 RM-5 RS-3 RS-3 RT-4 B3-3 RM-5 RM-5 RM-5 RM-5 C2-3 RM-5 C2-3 RM-5 B3-1 RS-3 | 3 GRAND BOULEVARD 3 GRAND BOULEVARD 3 ENGLEWOOD 3 WASHINGTON PARK 3 FULLER PARK 3 GRAND BOULEVARD 3 GRAND BOULEVARD 3 DOUGLAS 3 FULLER PARK 3 FULLER PARK 3 GRAND BOULEVARD 3 FULLER PARK | Partially Verified Partially Verified Unverified | |
| 20-03-123-018-0000 20-03-03-019-0000 20-16-206-054-0000 20-16-206-054-0000 20-04-201-017-0000 20-03-104-006-0000 20-03-407-037-0000 17-34-306-032-0000 17-34-306-033-0000 17-34-306-039-0000 17-34-306-039-0000 17-34-306-039-0000 17-34-309-0000 20-04-403-005-0000 20-04-403-005-0000 20-04-403-005-0000 20-01-121-018-0000 20-10-121-018-0000 20-10-121-018-0000 20-10-121-018-0000 | 4247 S CALUMET AVE 4322 S PRAIRIE AVE 344 W 56TH PL 5526 S LAFAYETTE AVE 3940 S WELLS ST 307 E PERSHING RD 4436 S VINCENNES AVE 29 E 36TH PL 3656 S WABASH AVE 3660 S WABASH AVE 3660 S WABASH AVE 10 E 37TH ST 3651 S INDIANA AVE 215 W 43RD ST 4319 S WELLS ST 542 E 44TH PL 4734 S PRINCETON AVE 209 E 50TH ST 5037 S INDIANA AVE 5131 S CALUMET AVE | Owned by City | RM-5 RM-5 RS-3 RS-3 RT-4 B3-3 RM-5 RM-5 RM-5 RM-5 C2-3 RM-5 C2-3 RM-5 B3-1 RS-3 RT-4 RS-3 RM-5 | 3 GRAND BOULEVARD 3 GRAND BOULEVARD 3 ENGLEWOOD 3 WASHINGTON PARK 3 FULLER PARK 3 GRAND BOULEVARD 3 GRAND BOULEVARD 3 DOUGLAS 3 FULLER PARK 3 FULLER PARK 3 GRAND BOULEVARD 3 FULLER PARK 3 GRAND BOULEVARD 3 WASHINGTON PARK | Partially Verified Partially Verified Unverified Unverified Unverified Unverified Unverified Unverified Unverified Unverified Unverified Unverified Unverified Unverified Unverified Unverified Unverified Unverified Unverified Unverified Unverified Unverified Unverified Unverified Unverified Unverified Unverified Unverified Unverified Unverified Unverified Unverified Unverified Unverified Unverified Unverified Unverified Unverified Unverified Unverified Unverified Unverified Unverified Unverified Unverified Unverified Unverified Unverified Unverified Unverified Unverified Unverified Unverified Unverified Unverified Unverified Unverified Unverified Unverified Unverified Unverified Unverified Unverified Unverified Unverified Unverified Unverified Unverified Unverified Unverified Unverified Unverified Unverified Unverified Unverified Unverified Unverified Unverified Unverified Unverified Unverified Unverified Unverified Unverified Unverified Unverified Unverified Unverified Unverified Unverified Unverified Unverified Unverified Unverified Unverified Unverified Unverified Unverified Unverified Unverified Unverified Unverified Unverified Unverified Unverified Unverified Unverified Unverified Unverified Unverified Unverified Unverified Unverified Unverified Unverified Unverified Unverified Unverified Unverified Unverified Unverified Unverified Unverified Unverified Unverified Unverified Unverified Unverified Unverified Unverified Unverified Unverified Unverified Unverified Unverified Unverified Unverified Unverified Unverified Unverified Unverified Unverified Unverified Unverified Unverified Unverified Unverified Unverified Unverified Unverified Unverified Unverified Unverified Unverified Unverified Unverified Unverified Unverified Unverified Unverified Unverified Unverified Unverified Unverified Unverified Unverified Unverified Unverified Unverified Un | |
| 20-03-123-018-0000 20-03-03-019-0000 20-16-200-018-0000 20-16-206-054-0000 20-04-201-017-0000 20-03-104-00-60000 20-03-407-037-0000 17-34-306-032-0000 17-34-306-033-0000 17-34-306-035-0000 17-34-306-046-0000 17-34-306-046-0000 17-34-306-046-0000 20-04-403-005-0000 20-04-403-005-0000 20-04-403-005-0000 20-01-121-018-0000 20-10-121-018-0000 20-10-121-018-0000 20-10-306-007-0000 20-10-306-007-0000 20-10-306-007-0000 | 4247 S CALUMET AVE 4322 S PRAIRIE AVE 344 W 56TH PI 5526 S LAFAYETTE AVE 3940 S WELLS ST 307 E PERSHING RD 4436 S VINCENNES AVE 29 E 36TH PL 3666 S WABASH AVE 3660 S WABASH AVE 10 E 37TH ST 3651 S INDIANA AVE 215 W 43RD ST 4319 S WELLS ST 542 E 44TH PL 4734 S PRINCETON AVE 209 E 50TH ST 5037 S INDIANA AVE 5131 S CALUMET AVE 5213 S CALUMET AVE | Owned by City | RM-5 RM-5 RS-3 RS-3 RT-4 B3-3 RM-5 RM-5 RM-5 RM-5 RM-5 RM-5 RM-5 B3-1 RS-3 RT-4 RS-3 RT-4 RS-3 RM-5 B3-3 RM-5 B3-3 RM-5 | 3 GRAND BOULEVARD 3 GRAND BOULEVARD 3 ENGLEWOOD 3 WASHINGTON PARK 3 FULLER PARK 3 GRAND BOULEVARD 3 GRAND BOULEVARD 3 DOUGLAS 3 FULLER PARK 3 FULLER PARK 3 GRAND BOULEVARD 3 WASHINGTON PARK | Partially Verified Partially Verified Unverified | |
| 20-03-123-018-0000 20-03-303-019-0000 20-16-200-018-0000 20-16-206-054-0000 20-04-201-017-0000 20-03-104-006-0000 20-03-407-037-0000 17-34-306-032-0000 17-34-306-035-0000 17-34-306-035-0000 17-34-306-035-0000 17-34-306-035-0000 20-04-403-005-0000 20-04-403-005-0000 20-04-403-005-0000 20-04-010-05-0000 20-10-101-05-0000 20-10-101-05-0000 20-10-101-05-0000 20-10-306-007-0000 20-10-306-007-0000 20-10-307-0013-0000 | 4247 S CALUMET AVE 4322 S PRAIRIE AVE 4322 S PRAIRIE AVE 3344 W 56TH PL 5526 S LAFAYETTE AVE 3940 S WELLS ST 307 E PERSHING RD 4436 S VINCENNES AVE 29 E 36TH PL 3666 S WABASH AVE 3666 S WABASH AVE 3666 S WABASH AVE 10 E 37TH ST 3651 S INDIANA AVE 215 W 43RD ST 4319 S WELLS ST 542 E 44TH PL 4734 S PRINCETON AVE 209 E 30TH ST 5037 S INDIANA AVE 5131 S CALUMET AVE 5213 S CALUMET AVE 5213 S CALUMET AVE 5213 S CALUMET AVE | Owned by City | RM-5 RM-5 RS-3 RS-3 RT-4 B3-3 RM-5 RM-5 RM-5 RM-5 RM-5 RM-5 RM-5 B3-1 RS-3 RT-4 RS-3 RT-4 RS-3 RM-5 B3-1 RS-3 RM-5 | 3 GRAND BOULEVARD 3 GRAND BOULEVARD 3 GRAND BOULEVARD 3 WASHINGTON PARK 3 FULLER PARK 3 GRAND BOULEVARD 3 GRAND BOULEVARD 3 DOUGLAS 3 FULLER PARK 3 GRAND BOULEVARD 3 WASHINGTON PARK 3 WASHINGTON PARK | Partially Verified Partially Verified Unverified | |
| 20-03-123-018-0000 20-03-03-019-0000 20-16-206-054-0000 20-16-206-054-0000 20-04-201-017-0000 20-03-104-006-0000 20-03-407-037-0000 17-34-306-032-0000 17-34-306-033-0000 17-34-306-033-0000 17-34-306-039-0000 17-34-309-0000 17-34-309-0000 17-34-309-0000 17-34-309-0000 20-04-403-005-0000 20-04-403-005-0000 20-03-408-027-00000 20-10-121-018-0000 20-10-121-018-0000 20-10-306-027-00000 20-10-306-027-00000 20-10-306-027-00000 20-10-307-013-00000 20-10-107-013-00000 20-10-107-013-00000 | 4247 S CALUMET AVE 4322 S PRAIRIE AVE 344 W 56TH PL 526 S LAFAYETTE AVE 3940 S WELLS ST 307 E PERSHING RD 4436 S VINCENNES AVE 29 E 36TH PL 3656 S WABASH AVE 3666 S WABASH AVE 3666 S WABASH AVE 10 E 37TH ST 3651 S INDIANA AVE 215 W 43RD ST 4319 S WELLS ST 542 E 44TH PL 4734 S PRINCETON AVE 209 E 30TH ST 5037 S INDIANA AVE 5131 S CALUMET AVE 5213 S CALUMET AVE 5213 S CALUMET AVE 5245 S STATE ST 4711 S CALUMET AVE | Owned by City | RM-5 RM-5 RS-3 RS-3 RT-4 B3-3 RM-5 RM-5 RM-5 C2-3 RM-5 RM-5 RM-5 B3-1 RS-3 RT-4 RS-3 RM-5 B3-3 RM-5 B3-3 RM-5 B3-3 | 3 GRAND BOULEVARD 3 GRAND BOULEVARD 3 ENGLEWOOD 3 WASHINGTON PARK 3 FULLER PARK 3 GRAND BOULEVARD 3 GRAND BOULEVARD 3 DOUGLAS 3 GRAND BOULEVARD 3 GRAND BOULEVARD 3 GRAND BOULEVARD 3 WASHINGTON PARK | Partially Verified Partially Verified Unverified | |
| 20-03-123-018-0000 20-03-03-019-0000 20-16-206-054-0000 20-16-206-054-0000 20-04-201-017-0000 20-03-104-006-0000 20-03-407-037-0000 17-34-306-032-0000 17-34-306-033-0000 17-34-306-035-0000 17-34-306-046-0000 17-34-306-046-0000 17-34-306-046-0000 17-34-306-046-0000 17-34-306-046-0000 17-34-306-046-0000 17-34-306-046-0000 17-34-306-046-0000 17-34-306-046-0000 17-34-309-04-0000 17-34-309-04-0000 17-34-309-04-0000 17-34-309-04-0000 17-34-309-04-0000 17-34-309-04-0000 17-34-309-04-0000 17-34-309-04-0000 17-34-309-04-0000 17-34-309-04-0000 17-34-309-04-0000 17-34-309-04-0000 17-34-309-04-0000 17-34-309-04-0000 17-34-309-04-0000 17-34-309-04-0000 17-34-309-04-0000 17-34-309-04-0000 17-34-309-04-0000 17-34-309-04-0000 17-34-309-04-0000 17-34-309-04-0000 17-34-309-04-04-0000 17-34-309-04-04-0000 17-34-309-04-04-0000 17-34-309-04-04-04-0000 17-34-309-04-04-04-0000 17-34-309-04-04-04-0000 17-34-309-04-04-04-0000 17-34-309-04-04-04-0000 17-34-309-04-04-04-0000 17-34-309-04-04-04-0000 17-34-309-04-04-0000 17-34-309-04-04-0000 17-34-309-04-04-0000 17-34-309-04-04-0000 17-34-309-04-0000 17-34-309-04-0000 17-34-309-04-0000 17-34-309-04-0000 17-34-309-04-0000 17-34-309-04-0000 17-34-309-04-0000 17-34-309-04-0000 17-34-309-04-0000 17-34-309-04-0000 17-34-309-04-0000 17-34-309-04-0000 17-34-309-04-04-0000 17-34-309-04-04-04-0000 17-34-309-04-04-04-04-0000 17-34-309-04-04-04-04-04-04-04-04-04-04-04-04-04- | 4247 S CALUMET AVE 4322 S PRAIRIE AVE 344 W 56TH PL 5526 S LAFAYETTE AVE 3940 S WELLS ST 307 E PERSHING RD 4436 S VINCENNES AVE 29 E 36TH PL 3665 S WABASH AVE 3660 S WABASH AVE 3666 S WABASH AVE 10 E 37TH ST 3651 S INDIANA AVE 215 W 43RD ST 4319 S WELLS ST 542 E 44TH PL 47734 S PRINCETON AVE 209 E 50TH ST 5037 S INDIANA AVE 5131 S CALUMET AVE 5345 S STATE ST 4711 S CALUMET AVE 5345 S STATE ST | Owned by City | RM-5 RM-5 RS-3 RS-3 RT-4 B3-3 RM-5 RM-5 RM-5 RM-5 RM-5 B3-1 RS-3 RT-4 RS-3 RT-4 RS-3 RM-5 B3-3 RM-5 B3-3 RM-5 B3-3 RM-5 | 3 GRAND BOULEVARD 3 GRAND BOULEVARD 3 ENGLEWOOD 3 WASHINGTON PARK 3 FULLER PARK 3 GRAND BOULEVARD 3 GRAND BOULEVARD 3 DOUGLAS 4 DOUGLAS 5 DOUGLAS 5 DOUGLAS 5 DOUGLAS 5 DOUGLAS 6 DOUGLAS 7 DULLER PARK 7 FULLER PARK 7 FULLER PARK 7 GRAND BOULEVARD 7 GRAND BOULEVARD 7 GRAND BOULEVARD 7 GRAND BOULEVARD 7 WASHINGTON PARK 7 WASHINGTON PARK 7 WASHINGTON PARK 7 GRAND BOULEVARD 7 WASHINGTON PARK 7 GRAND BOULEVARD 7 WASHINGTON PARK 7 GRAND BOULEVARD 7 GRAND BOULEVARD 7 GRAND BOULEVARD 7 WASHINGTON PARK 7 GRAND BOULEVARD | Partially Verified Partially Verified Unverified | |
| 20-03-123-018-0000 20-03-303-019-0000 20-16-200-018-0000 20-16-206-054-0000 20-04-201-017-0000 20-03-104-006-0000 20-03-407-037-0000 17-34-306-032-0000 17-34-306-032-0000 17-34-306-035-0000 17-34-306-035-0000 17-34-306-035-0000 17-34-306-035-0000 20-04-403-005-0000 20-04-403-005-0000 20-04-403-005-0000 20-10-101-005-0000 20-10-101-05-0000 20-10-101-05-0000 20-10-101-0000 20-10-101-00000 20-10-105-002-0000 20-10-105-002-0000 20-10-105-002-0000 20-10-306-002-0000 20-10-306-002-0000 20-10-105-002-0000 20-10-306-002-0000 20-10-309-055-00000 20-10-309-055-10-0000 20-10-309-055-10-0000 20-10-309-055-10-0000 | 4247 S CALUMET AVE 4322 S PRAIRIE AVE 4322 S PRAIRIE AVE 3344 W 56TH PL 5526 S LAFAYETTE AVE 3940 S WELLS ST 307 E PERSHING RD 4436 S VINCENNES AVE 29 E 36TH PL 3666 S WABASH AVE 3666 S WABASH AVE 3666 S WABASH AVE 10 E 37TH ST 3651 S INDIANA AVE 215 W 43RD ST 4319 S WELLS ST 542 E 44TH PL 4734 S PRINCETON AVE 209 E 30TH ST 5037 S INDIANA AVE 5131 S CALUMET AVE 5213 S CALUMET AVE 5345 S STATE ST 4711 S CALUMET AVE 530 W GARFIELD BLVD 5422 S MICHIGAN AVE | Owned by City | RM-5 RM-5 RS-3 RS-3 RT-4 B3-3 RM-5 RM-5 RM-5 RM-5 RM-5 RM-5 RM-5 B3-1 RS-3 RM-4 RS-3 RM-5 B3-3 RM-5 B3-3 RM-5 B3-3 RM-5 B3-3 RM-5 | 3 GRAND BOULEVARD 3 GRAND BOULEVARD 3 ENGLEWOOD 3 WASHINGTON PARK 3 FULLER PARK 3 GRAND BOULEVARD 3 GRAND BOULEVARD 3 DOUGLAS 3 GRAND BOULEVARD 3 GRAND BOULEVARD 3 GRAND BOULEVARD 3 WASHINGTON PARK | Partially Verified Partially Verified Unverified | |
| 20-03-123-018-0000 20-03-03-019-0000 20-16-206-054-0000 20-16-206-054-0000 20-04-201-017-0000 20-03-104-006-0000 20-03-407-037-0000 17-34-306-032-0000 17-34-306-033-0000 17-34-306-033-0000 17-34-306-033-0000 17-34-309-0000 17-34-309-0000 20-04-03-005-0000 20-04-03-005-0000 20-04-03-005-0000 20-01-0121-005-0000 20-10-121-015-0000 20-10-1306-022-0000 20-10-307-013-0000 20-10-105-002-0000 20-10-105-002-0000 20-10-105-002-0000 20-10-105-002-0000 20-10-105-002-0000 20-10-105-002-0000 20-10-105-002-0000 20-10-105-002-0000 20-10-105-002-0000 20-10-109-002-0000 20-10-109-005-0000 20-10-109-005-0000 20-10-109-005-0000 20-10-109-005-0000 | 4247 S CALUMET AVE 4322 S PRAIRIE AVE 344 W 56TH PL 5526 S LAFAYETTE AVE 3940 S WELLS ST 307 E PERSHING RD 4436 S VINCENNES AVE 29 E 36TH PL 3656 S WABASH AVE 3666 S WABASH AVE 3666 S WABASH AVE 10 E 37TH ST 3651 S INDIANA AVE 215 W 43RD ST 4319 S WELLS ST 542 E 44TH PL 4734 S PRINCETON AVE 209 E 50TH ST 5037 S INDIANA AVE 5131 S CALUMET AVE 5213 S CALUMET AVE 5213 S CALUMET AVE 5213 S CALUMET AVE 5214 S CALUMET AVE 530 W GARFIELD BLVD 5422 S MICHIGAN AVE 315 W 44RH PL | Owned by City | RM-5 RM-5 RS-3 RS-3 RT-4 B3-3 RM-5 RM-5 RM-5 RM-5 RM-5 RM-5 RM-5 RM-5 | 3 GRAND BOULEVARD 3 GRAND BOULEVARD 3 ENGLEWOOD 3 WASHINGTON PARK 3 FULLER PARK 3 GRAND BOULEVARD 3 GRAND BOULEVARD 3 DOUGLAS 3 FULLER PARK 3 GRAND BOULEVARD 3 GRAND BOULEVARD 3 WASHINGTON PARK 3 WASHINGTON PARK 3 WASHINGTON PARK 3 WASHINGTON PARK 3 GRAND BOULEVARD 3 FULLER PARK 3 WASHINGTON PARK 3 FULLER PARK 3 WASHINGTON PARK 3 WASHINGTON PARK | Partially Verified Partially Verified Unverified | |
| 20-03-123-018-0000 20-03-03-019-0000 20-16-206-054-0000 20-16-206-054-0000 20-04-201-017-0000 20-03-104-006-0000 20-03-407-037-0000 17-34-306-032-0000 17-34-306-033-0000 17-34-306-035-0000 17-34-306-046-0000 17-34-306-046-0000 17-34-309-04000 20-04-403-005-0000 20-04-403-005-0000 20-04-403-005-0000 20-10-121-018-0000 20-10-121-018-0000 20-10-307-013-0000 20-10-307-013-0000 20-10-307-013-0000 20-10-309-015-01000 20-10-309-015-010000 20-10-309-015-010000 20-09-211-005-0000 20-09-211-005-0000 | 4247 S CALUMET AVE 4322 S PRAIRIE AVE 4322 S PRAIRIE AVE 3344 W 56TH PL 5526 S LAFAYETTE AVE 3940 S WELLS ST 307 E PERSHING RD 4436 S VINCENNES AVE 29 E 36TH PL 3666 S WABASH AVE 3666 S WABASH AVE 3666 S WABASH AVE 10 E 37TH ST 3651 S INDIANA AVE 215 W 43RD ST 4319 S WELLS ST 542 E 44TH PL 4734 S PRINCETON AVE 209 E 30TH ST 5037 S INDIANA AVE 5131 S CALUMET AVE 5213 S CALUMET AVE 5345 S STATE ST 4711 S CALUMET AVE 530 W GARFIELD BLVD 5422 S MICHIGAN AVE | Owned by City | RM-5 RM-5 RS-3 RS-3 RT-4 B3-3 RM-5 RM-5 RM-5 RM-5 RM-5 RM-5 RM-5 B3-1 RS-3 RM-4 RS-3 RM-5 B3-3 RM-5 B3-3 RM-5 B3-3 RM-5 B3-3 RM-5 | 3 GRAND BOULEVARD 3 GRAND BOULEVARD 3 GRAND BOULEVARD 3 ENGLEWOOD 3 WASHINGTON PARK 3 FULLER PARK 3 GRAND BOULEVARD 3 DOUGLAS 3 FULLER PARK 3 GRAND BOULEVARD 3 WASHINGTON PARK 3 WASHINGTON PARK 3 WASHINGTON PARK 3 WASHINGTON PARK 3 GRAND BOULEVARD 3 FULLER PARK 3 GRAND BOULEVARD 3 FULLER PARK 3 WASHINGTON PARK 3 GRAND BOULEVARD 3 FULLER PARK 3 WASHINGTON PARK 3 GRAND BOULEVARD 3 FULLER PARK 3 FULLER PARK 3 FULLER PARK | Partially Verified Partially Verified Unverified Unveri | |
| 20-03-123-018-0000 20-03-03-019-0000 20-16-206-054-0000 20-16-206-054-0000 20-04-201-017-0000 20-03-104-006-0000 20-03-407-037-0000 17-34-306-032-0000 17-34-306-033-0000 17-34-306-033-0000 17-34-306-033-0000 17-34-309-0000 17-34-309-0000 20-04-03-005-0000 20-04-03-005-0000 20-04-03-005-0000 20-01-0121-005-0000 20-10-121-015-0000 20-10-1306-022-0000 20-10-307-013-0000 20-10-105-002-0000 20-10-105-002-0000 20-10-105-002-0000 20-10-105-002-0000 20-10-105-002-0000 20-10-105-002-0000 20-10-105-002-0000 20-10-105-002-0000 20-10-105-002-0000 20-10-109-002-0000 20-10-109-005-0000 20-10-109-005-0000 20-10-109-005-0000 20-10-109-005-0000 | 4247 S CALUMET AVE 4322 S PRAIRIE AVE 4344 W 56TH PL 5526 S LAFAYETTE AVE 3940 S WELLS ST 307 E PERSHING RD 4436 S VINCENNES AVE 29 E 36TH PL 3666 S WABASH AVE 3666 S WABASH AVE 3666 S WABASH AVE 10 E 37TH ST 3651 S INDIANA AVE 215 W 43RD ST 4319 S WELLS ST 542 E 44TH PL 4734 S PRINCETON AVE 209 E 50TH ST 5037 S INDIANA AVE 5131 S CALUMET AVE 5345 S STATE ST 4711 S CALUMET AVE 5345 S STATE ST 4711 S CALUMET AVE 530 W GARRIELD BLVD 5422 S MICHIGAN AVE 315 W 48TH PL | Owned by City | RM-5 RM-5 RS-3 RS-3 RT-4 B3-3 RM-5 RM-5 RM-5 RM-5 RM-5 RM-5 B3-1 RS-3 RT-4 RS-3 RM-5 B3-3 RM-5 B3-3 RM-5 B3-3 RM-5 RM-5 RM-5 RM-5 RM-5 RM-5 RM-5 RM-5 | 3 GRAND BOULEVARD 3 GRAND BOULEVARD 3 ENGLEWOOD 3 WASHINGTON PARK 3 FULLER PARK 3 GRAND BOULEVARD 3 GRAND BOULEVARD 3 DOUGLAS 3 FULLER PARK 3 GRAND BOULEVARD 3 GRAND BOULEVARD 3 WASHINGTON PARK 3 WASHINGTON PARK 3 WASHINGTON PARK 3 WASHINGTON PARK 3 GRAND BOULEVARD 3 FULLER PARK 3 WASHINGTON PARK 3 FULLER PARK 3 WASHINGTON PARK 3 WASHINGTON PARK | Partially Verified Partially Verified Unverified | |
| 20-03-123-018-0000 20-03-303-019-0000 20-16-200-018-0000 20-16-206-054-0000 20-04-201-017-0000 20-03-104-006-0000 20-03-407-037-0000 17-34-306-032-0000 17-34-306-035-0000 17-34-306-035-0000 17-34-306-035-0000 17-34-306-035-0000 17-34-306-035-0000 20-03-408-035-0000 20-04-403-005-0000 20-04-403-005-0000 20-03-408-027-0000 20-10-101-005-0000 20-10-101-05-0000 20-10-101-05-0000 20-10-105-0000 20-10-105-0000 20-10-105-0000 20-10-105-0000 20-10-105-0000 20-10-309-051-0000 20-10-309-051-0000 20-10-309-051-0000 20-10-309-051-0000 20-09-211-005-0000 20-09-211-005-0000 20-09-211-005-0000 20-09-211-005-0000 20-09-211-005-0000 20-09-211-005-0000 | 4247 S CALUMET AVE 4322 S PRAIRIE AVE 4322 S PRAIRIE AVE 3344 W 56TH PL 5526 S LAFAYETTE AVE 3940 S WELLS ST 397 E PERSHING RD 4436 S VINCENNES AVE 29 E 36TH PL 3666 S WABASH AVE 3666 S WABASH AVE 3666 S WABASH AVE 16 E 37TH ST 3651 S INDIANA AVE 215 W 43RD ST 4319 S WELLS ST 542 E 44TH PL 4734 S PRINCETON AVE 209 E 30TH ST 5037 S INDIANA AVE 5131 S CALUMET AVE 5213 S CALUMET AVE 5345 S STATE ST 4711 S CALUMET AVE 530 W GARFIELD BLVD 5422 S MICHIGAN AVE 315 W 48TH PL 5111 S CHILUMET AVE 315 W 48TH PL 5011 S SHIELDS AVE 4810 S WABASH AVE | Owned by City | RM-5 RM-5 RS-3 RS-3 RS-3 RT-4 B3-3 RM-5 RM-5 RM-5 RM-5 RM-5 RM-5 B3-1 RS-3 RT-4 RS-3 RM-5 B3-3 RM-5 B3-3 RM-5 RM-5 RM-5 RM-5 RM-5 RM-5 RM-5 RM-7 RS-3 RT-4 RS-3 RM-5 RM-5 RM-5 RM-5 RM-5 RM-5 RM-5 RM-5 | 3 GRAND BOULEVARD 3 GRAND BOULEVARD 3 GRAND BOULEVARD 3 WASHINGTON PARK 3 FULLER PARK 3 GRAND BOULEVARD 3 GRAND BOULEVARD 3 DOUGLAS 3 WOLLER PARK 3 FULLER PARK 3 GRAND BOULEVARD 3 GRAND BOULEVARD 3 WASHINGTON PARK 3 WASHINGTON PARK 3 WASHINGTON PARK 3 GRAND BOULEVARD 3 FULLER PARK 3 WASHINGTON PARK 3 FULLER PARK 3 GRAND BOULEVARD | Partially Verified Partially Verified Unverified | |
| 20-03-123-018-0000 20-03-303-019-0000 20-16-200-018-0000 20-16-206-054-0000 20-04-201-017-0000 20-03-104-006-0000 20-03-407-037-0000 17-34-306-032-0000 17-34-306-032-0000 17-34-306-035-0000 17-34-306-035-0000 17-34-306-035-0000 17-34-306-035-0000 20-03-408-035-0000 20-04-403-005-0000 20-04-403-005-0000 20-03-408-027-0000 20-03-408-027-0000 20-10-10-10-05-0000 20-10-306-007-0000 20-10-307-013-0000 20-10-307-013-0000 20-10-309-015-010-0000 20-10-309-015-0000 20-10-10-05-00000 20-10-10-05-00000 20-10-10-05-00000 20-10-10-05-00000 20-10-10-05-00000 20-10-10-05-00000 20-10-10-05-00000 20-10-10-05-00000 20-10-10-05-00000 20-10-10-05-00000 20-10-10-05-00000 20-10-10-05-00000 20-10-10-05-00000 20-10-10-10-05-00000 20-10-10-05-00000 20-10-10-05-00000 20-10-10-05-00000 20-10-10-05-00000 20-10-10-05-00000 20-10-10-05-00000 20-10-10-05-00000 | 4247 S CALUMET AVE 4322 S PRAIRIE AVE 344 W 56TH PL 5526 S LAFAYETTE AVE 3940 S WELLS ST 307 E PERSHING RD 4436 S VINCENNES AVE 29 E 36TH PL 3656 S WABASH AVE 3660 S WABASH AVE 3660 S WABASH AVE 10 E 37TH ST 3651 S INDIANA AVE 215 W 43RD ST 4319 S WELLS ST 542 E 44TH PL 4734 S PRINCETON AVE 209 E 30TH ST 5037 S INDIANA AVE 5131 S CALUMET AVE 5131 S CALUMET AVE 5213 S CALUMET AVE 5213 S CALUMET AVE 350 W GARFIELD BLVD 5422 S MICHIGAN AVE 315 S HELDS AVE 4810 S WABASH AVE 318 E 49TH ST 5213 S WABASH AVE 318 E 49TH ST | Owned by City | RM-5 RM-5 RS-3 RS-3 RS-3 RM-5 RM-5 RM-5 RM-5 RM-5 RM-5 RM-5 B3-1 RS-3 RM-5 B3-1 RS-3 RM-5 B3-1 RS-3 RM-5 RM-5 RM-5 RM-5 RM-5 RM-5 RM-7 RM-7 RM-7 RM-7 RM-7 RM-7 RM-7 RM-7 | 3 GRAND BOULEVARD 3 GRAND BOULEVARD 3 GRAND BOULEVARD 3 WASHINGTON PARK 3 FULLER PARK 3 GRAND BOULEVARD 3 GRAND BOULEVARD 3 DOUGLAS 3 WOLLER PARK 3 FULLER PARK 3 GRAND BOULEVARD 3 GRAND BOULEVARD 3 WASHINGTON PARK 3 WASHINGTON PARK 3 WASHINGTON PARK 3 FULLER PARK 3 GRAND BOULEVARD 3 WASHINGTON PARK | Partially Verified Partially Verified Unverified | |
| 20-03-123-018-0000 20-03-03-019-0000 20-16-206-054-0000 20-16-206-054-0000 20-03-104-006-0000 20-03-104-006-0000 20-03-407-037-0000 17-34-306-032-0000 17-34-306-033-0000 17-34-306-033-0000 17-34-306-035-0000 17-34-306-039-0000 17-34-306-039-0000 17-34-306-039-0000 17-34-309-044-0000 20-04-403-005-0000 20-04-403-005-0000 20-03-048-007-0000 20-10-121-018-0000 20-10-121-018-0000 20-10-307-013-0000 20-10-307-013-0000 20-10-307-013-0000 20-10-309-021-0000 20-10-309-021-0000 20-10-309-021-0000 20-10-10-0000 20-10-10-0000 20-10-10-0000 20-10-10-0000 20-10-10-0000 20-10-10-0000 20-10-10-0000 20-10-10-0000 20-10-10-0000 20-10-10-0000 20-10-10-0000 20-10-10-0000 20-10-10-0000 20-10-10-0000 20-10-10-00000 20-10-10-0000 20-10-10-00000 20-10-10-00000 20-10-10-00000 20-10-301-024-0000 20-10-301-024-0000 20-10-301-031-048-0000 20-10-301-031-048-0000 | 4247 S CALUMET AVE 4322 S PRAIRIE AVE 344 W 56TH PL 5526 S LAFAYETTE AVE 3940 S WELLS ST 307 E PERSHING RD 4436 S VINCENNES AVE 29 E 36TH PL 3665 S WABASH AVE 3666 S WABASH AVE 3666 S WABASH AVE 10 E 37TH ST 3651 S INDIANA AVE 215 W 43RD ST 4319 S WELLS ST 542 E 44TH PL 47734 S PRINCETON AVE 209 E 50TH ST 5037 S INDIANA AVE 5131 S CALUMET AVE 5345 S STATE ST 4711 S CALUMET AVE 5345 S TATE ST 4711 S CALUMET AVE 350 W GARFIELD BLVD 5422 S MICHIGAN AVE 315 W 48TH PL 5011 S SHIELDS AVE 4810 S WABASH AVE | Owned by City | RM-5 RM-5 RS-3 RS-3 RT-4 B3-3 RM-5 RM-5 RM-5 RM-5 RM-5 RM-5 B3-1 RS-3 RT-4 RS-3 RM-5 B3-3 RM-5 B3-3 RM-5 RM-5 RM-5 RM-5 RM-5 RS-3 RT-4 RS-3 RM-5 RM-5 RM-5 RM-5 RM-5 RM-5 RM-5 RM-5 | 3 GRAND BOULEVARD 3 GRAND BOULEVARD 3 ENGLEWOOD 3 WASHINGTON PARK 3 FULLER PARK 3 GRAND BOULEVARD 3 GRAND BOULEVARD 3 DOUGLAS 4 DOUGLAS 5 DOUGLAS 5 DOUGLAS 5 DOUGLAS 5 DOUGLAS 6 DOUGLAS 7 FULLER PARK 7 FULLER PARK 7 FULLER PARK 8 GRAND BOULEVARD 9 GRAND BOULEVARD 9 WASHINGTON PARK 9 WASHINGTON PARK 9 WASHINGTON PARK 9 WASHINGTON PARK 9 GRAND BOULEVARD 1 FULLER PARK 1 GRAND BOULEVARD 1 FULLER PARK 1 GRAND BOULEVARD 1 FULLER PARK 1 FULLER PARK 1 FULLER PARK 1 GRAND BOULEVARD | Partially Verified Partially Verified Unverified | |
| 20-03-123-018-0000 20-03-03-019-0000 20-16-206-054-0000 20-16-206-054-0000 20-04-201-017-0000 20-03-104-006-0000 20-03-104-006-0000 20-03-407-037-0000 17-34-306-032-0000 17-34-306-033-0000 17-34-306-035-0000 17-34-306-046-0000 20-04-403-005-0000 20-04-403-005-0000 20-03-408-027-0000 20-03-408-027-0000 20-10-121-018-0000 20-10-121-018-0000 20-10-130-0000 20-10-130-0000 20-10-130-0000 20-10-130-0000 20-10-130-0000 20-10-130-0000 20-10-130-0000 20-10-130-0000 20-10-130-0000 20-10-130-0000 20-10-130-0000 20-10-105-0000 20-10-105-0000 20-10-106-0021-0000 20-10-110-020000 20-10-110-020000 20-10-110-020000 20-10-110-020000 20-10-110-020000 20-10-110-020000 20-10-110-020000 20-10-110-020000 20-10-110-020000 20-10-110-020000 20-10-110-020000 20-10-301-048-0000 20-10-301-048-0000 20-10-318-002-0000 20-05-113-016-0000 20-05-113-016-0000 20-05-113-016-0000 20-05-113-016-0000 | 4247 S CALUMET AVE 4322 S PRAIRIE AVE 4324 W 56TH PL 5526 S LAFAYETTE AVE 3940 S WELLS ST 307 E PERSHING RD 4436 S VINCENNES AVE 29 E 36TH PL 3666 S WABASH AVE 3660 S WABASH AVE 3666 S WABASH AVE 10 E 37TH ST 3651 S INDIANA AVE 215 W 43RD ST 4319 S WELLS ST 542 E 44TH PL 4734 S PRINCETON AVE 209 E 50TH ST 5037 S INDIANA AVE 5131 S CALUMET AVE 5345 S STATE ST 4711 S CALUMET AVE 5345 S STATE ST 5471 S WABASH AVE 518 S MICHIGAN AVE 518 S MICHIGAN AVE 518 S MICHIGAN AVE 518 S MICHIGAN AVE 519 E GARFIELD BLVD 5351 S UNION AVE | Owned by City | RM-5 RM-5 RS-3 RS-3 RT-4 B3-3 RM-5 RM-5 RM-5 RM-5 RM-5 RM-5 B3-1 RS-3 RT-4 RS-3 RM-5 B3-3 RM-5 B3-3 RM-5 RM-5 RM-5 RM-5 RM-5 RM-5 RM-5 RM-5 | 3 GRAND BOULEVARD 3 GRAND BOULEVARD 3 GRAND BOULEVARD 3 FULLER PARK 3 FULLER PARK 3 FULLER PARK 3 DOUGLAS 3 FULLER PARK 3 GRAND BOULEVARD 3 GRAND BOULEVARD 3 GRAND BOULEVARD 3 GRAND BOULEVARD 4 GRAND BOULEVARD 5 GRAND BOULEVARD 5 GRAND BOULEVARD 6 GRAND BOULEVARD 7 GRAN | Partially Verified Partially Verified Unverified Unveri | |
| 20-03-123-018-0000 20-03-03-019-0000 20-16-206-054-0000 20-16-206-054-0000 20-04-201-017-0000 20-03-104-006-0000 20-03-407-037-0000 17-34-306-032-0000 17-34-306-033-0000 17-34-306-033-0000 17-34-306-039-0000 17-34-306-039-0000 17-34-306-039-0000 20-04-403-005-0000 20-04-403-005-0000 20-04-403-005-0000 20-01-121-018-0000 20-10-121-018-0000 20-10-121-018-0000 20-10-306-027-0000 20-10-306-027-0000 20-10-306-027-0000 20-10-105-0000 20-10-105-00000 20-10-105-0000 20-10-105-0000 20-10-105-0000 20-10-105-0000 20-10-105-0000 20-10-105-0000 20-10-105-0000 20-10-105-0000 20-10-105-0000 20-10-105-0000 20-10-105-0000 20-10-105-0000 20-10-105-0000 20-10-105-0000 20-10-105-0000 20-10-105-0000 20-10-105-00000 20-10-105-0000 20-10-105-0000 20-10-105-0000 20-10-105-0000 20-10-105-0000 20-10-105-0000 20-10-105-0000 20-10-105-0000 20-10-105-0000 20-10-105-0000 | 4247 S CALUMET AVE 4322 S PRAIRIE AVE 344 W 56TH PL 526 S LAFAYETTE AVE 3940 S WELLS ST 307 E PERSHING RD 4436 S VINCENNES AVE 29 E 36TH PL 3656 S WABASH AVE 3660 S WABASH AVE 3660 S WABASH AVE 10 E 37TH ST 3651 S INDIANA AVE 215 W 43RD ST 4319 S WELLS ST 542 E 44TH PL 4734 S PRINCETON AVE 209 E 36TH ST 5037 S INDIANA AVE 5131 S CALUMET AVE 5131 S CALUMET AVE 5131 S CALUMET AVE 5130 S CARUMET AVE 350 W GARFIELD BLVD 5422 S MICHIGAN AVE 315 W 48TH PL 5011 S SHELDS AVE 4810 S WABASH AVE 318 E 49TH ST 5213 S WABASH AVE 5188 S MICHIGAN AVE 5196 S AVBASH AVE 5188 S WABASH AVE 5188 S MICHIGAN AVE 5196 S AVBASH AVE 5196 S AVBICHIGAN AVE 5196 S AVBASH AVE 5197 S GARFIELD BLVD 5511 S WABASH AVE 5188 S MICHIGAN AVE 5196 S AVBASH AVE 5196 S AVBICHIGAN AVE 5197 S GARFIELD BLVD 5511 S UNION AVE 5511 S UNION AVE | Owned by City | RM-5 RM-5 RS-3 RS-3 RS-3 RT-4 B3-3 RM-5 RM-5 RM-5 RM-5 RM-5 RM-5 RM-5 RM-5 | 3 GRAND BOULEVARD 3 GRAND BOULEVARD 3 ENGLEWOOD 3 WASHINGTON PARK 3 FULLER PARK 3 GRAND BOULEVARD 3 GRAND BOULEVARD 3 GRAND BOULEVARD 3 DOUGLAS 3 FULLER PARK 3 FULLER PARK 3 GRAND BOULEVARD 3 GRAND BOULEVARD 3 WASHINGTON PARK 3 WASHINGTON PARK 3 WASHINGTON PARK 3 WASHINGTON PARK 3 FULLER PARK 3 FULLER PARK 3 GRAND BOULEVARD 3 FULLER PARK 3 GRAND BOULEVARD 3 WASHINGTON PARK 3 WASHINGTON PARK 3 WASHINGTON PARK 3 NEW CITY 3 WASHINGTON PARK | Partially Verified Partially Verified Unverified | |
| 20-03-123-018-0000 20-03-03-019-0000 20-16-206-054-0000 20-16-206-054-0000 20-03-104-006-0000 20-03-104-006-0000 20-03-407-037-0000 17-34-306-032-0000 17-34-306-033-0000 17-34-306-033-0000 17-34-306-033-0000 17-34-306-039-0000 17-34-306-039-0000 17-34-306-039-0000 17-34-306-039-0000 17-34-309-04-0000 20-04-03-005-0000 20-04-03-005-0000 20-04-03-005-0000 20-10-121-018-0000 20-10-121-018-0000 20-10-306-022-0000 20-10-306-022-0000 20-10-307-013-0000 20-10-309-054-0000 20-10-309-054-0000 20-10-309-054-0000 20-10-301-038-0000 20-10-301-038-0000 20-10-301-038-0000 20-10-301-038-0000 20-10-301-038-0000 20-10-301-038-0000 20-10-301-038-0000 20-10-301-038-0000 20-10-301-038-0000 20-10-301-038-0000 20-10-301-038-0000 20-10-301-038-0000 20-10-301-038-0000 20-10-314-001-0000 20-10-314-001-0000 20-10-314-001-0000 20-10-314-001-0000 20-10-314-001-0000 20-10-314-001-0000 20-10-314-001-0000 20-10-314-001-0000 | 4247 S CALUMET AVE 4322 S PRAIRIE AVE 344 W 56TH PL 5266 S LAFAYETTE AVE 3940 S WELLS ST 307 E PERSHING RD 4436 S VINCENNES AVE 29 E 36TH PL 3656 S WABASH AVE 3660 S WABASH AVE 3660 S WABASH AVE 10 E 37TH ST 3651 S INDIANA AVE 215 W 43RD ST 4319 S WELLS ST 542 E 44TH PL 4734 S PRINCETON AVE 209 E 50TH ST 5037 S INDIANA AVE 5131 S CALUMET AVE 5213 S CALUMET AVE 5213 S CALUMET AVE 5345 S STATE ST 4711 S CALUMET AVE 350 W GARFIELD BLVD 5422 S MICHIGAN AVE 315 W 48TH PL 5011 S SHIELDS AVE 318 E 49TH ST 5213 S WABASH AVE 318 E 49TH ST 5213 S WABASH AVE 318 E AGRIFLED BLVD 5351 S WABASH AVE 5168 S MICHIGAN AVE 5168 S MICHIGAN AVE 517 S WABASH AVE 518 S WABASH AVE 519 S GARFIELD BLVD 5351 S UNION AVE 5115 S UNION AVE 5115 S UNION AVE | Owned by City | RM-5 RM-5 RM-5 RS-3 RS-3 RT-4 B3-3 RM-5 RM-5 RM-5 RM-5 RM-5 RM-5 B3-1 RS-3 RT-4 RS-3 RM-5 B3-3 RM-5 B3-3 RM-5 RM-5 RM-5 RM-5 RM-5 RM-5 RM-5 RM-5 | 3 GRAND BOULEVARD 3 GRAND BOULEVARD 3 ENGLEWOOD 3 WASHINGTON PARK 3 FULLER PARK 3 GRAND BOULEVARD 3 GRAND BOULEVARD 3 DOUGLAS 3 PULLER PARK 3 FULLER PARK 3 GRAND BOULEVARD 3 GRAND BOULEVARD 3 WASHINGTON PARK 3 WASHINGTON PARK 3 WASHINGTON PARK 3 FULLER PARK 3 GRAND BOULEVARD 3 WASHINGTON PARK | Partially Verified Partially Verified Unverified Unveri | |
| 20-03-123-018-0000 20-03-03-019-0000 20-16-206-054-0000 20-16-206-054-0000 20-04-201-017-0000 20-03-104-006-0000 20-03-407-037-0000 17-34-306-032-0000 17-34-306-033-0000 17-34-306-033-0000 17-34-306-035-0000 17-34-306-046-0000 20-04-03-005-0000 20-03-408-027-0000 20-03-408-027-0000 20-03-408-027-0000 20-10-121-018-0000 20-10-121-018-0000 20-10-307-018-0000 20-10-307-018-0000 20-10-308-0000 20-10-308-0000 20-10-308-0000 20-10-308-0000 20-10-308-0000 20-10-308-0000 20-10-308-0000 20-10-308-0000 20-10-308-0000 20-10-308-0000 20-10-308-0000 20-10-308-0000 20-10-308-0000 20-10-308-0000 20-10-308-0000 20-10-308-0000 20-10-308-0000 20-10-308-0000 20-10-308-0000 20-10-308-0000 20-10-308-0000 20-10-308-0000 20-10-308-0000 20-10-308-0000 20-10-308-0000 20-10-318-002-0000 20-10-318-002-0000 20-10-318-002-0000 20-10-304-038-0000 20-10-304-038-0000 20-10-304-038-0000 20-10-304-038-0000 20-10-304-038-0000 20-10-304-038-0000 | 4247 S CALUMET AVE 4322 S PRAIRIE AVE 4342 S PRAIRIE AVE 3344 W 56TH PL 5526 S LAFAYETTE AVE 3940 S WELLS ST 307 E PERSHING RD 4436 S VINCENNES AVE 29 E 36TH PL 3666 S WABASH AVE 3666 S WABASH AVE 3666 S WABASH AVE 10 E 37TH ST 3651 S INDIANA AVE 215 W 43RD ST 4319 S WELLS ST 542 E 44TH PL 4734 S PRINCETON AVE 209 E 50TH ST 5037 S INDIANA AVE 5131 S CALUMET AVE 5345 S STATE ST 4711 S CALUMET AVE 5345 S STATE ST 5471 S WABASH AVE 5188 S MICHIGAN AVE 5118 S WABASH AVE 5168 S MICHIGAN AVE 5118 S MICHIGAN AVE 5118 S WABASH AVE | Owned by City | RM-5 RM-5 RS-3 RS-3 RT-4 B3-3 RM-5 RM-5 RM-5 RM-5 RM-5 RM-5 B3-1 RS-3 RT-4 RS-3 RT-4 RS-3 RM-5 B3-3 RM-5 RM-5 RM-5 RM-5 RM-5 RM-5 RM-5 RM-5 | 3 GRAND BOULEVARD 3 GRAND BOULEVARD 3 GRAND BOULEVARD 3 FULLER PARK 3 FULLER PARK 3 DOUGLAS 3 FULLER PARK 3 GRAND BOULEVARD 4 GRAND BOULEVARD 5 GRAND BOULEVARD 5 GRAND BOULEVARD 6 GRAND BOULEVARD 7 GRAND BO | Partially Verified Partially Verified Unverified Unveri | |
| 20-03-123-018-0000 20-03-03-019-0000 20-16-206-054-0000 20-16-206-054-0000 20-04-201-017-0000 20-03-104-006-0000 20-03-407-037-0000 17-34-306-032-0000 17-34-306-033-0000 17-34-306-033-0000 17-34-306-033-0000 17-34-306-033-0000 17-34-306-033-0000 17-34-306-033-0000 17-34-306-035-0000 20-04-030-005-0000 20-04-030-05-0000 20-04-030-05-0000 20-01-121-018-0000 20-10-121-018-0000 20-10-306-027-0000 20-10-306-027-0000 20-10-306-007-0000 20-10-307-013-0000 20-10-307-013-0000 20-10-307-013-0000 20-10-307-013-0000 20-10-307-013-0000 20-10-307-013-0000 20-10-301-048-0000 20-10-310-048-0000 20-10-310-048-0000 20-10-311-048-0000 20-10-311-048-0000 20-10-311-048-0000 20-10-311-048-0000 20-10-311-048-0000 20-10-314-048-0000 20-10-314-048-0000 20-10-314-048-0000 20-10-314-048-0000 20-10-314-048-0000 20-10-314-048-0000 20-10-314-048-0000 20-10-314-048-0000 20-10-305-005-0000 | 4247 S CALUMET AVE 4322 S PRAIRIE AVE 344 W 56TH PL 526 S LAFAYETTE AVE 3940 S WELLS ST 307 E PERSHING RD 4436 S VINCENNES AVE 29 E 36TH PL 3656 S WABASH AVE 3660 S WABASH AVE 3660 S WABASH AVE 10 E 37TH ST 3651 S INDIANA AVE 215 W 43RD ST 4319 S WELLS ST 542 E 44TH PL 4734 S PRINCETON AVE 209 E 36TH ST 5037 S INDIANA AVE 5131 S CALUMET AVE 5131 S WABASH AVE 514 S SHELDS AVE 515 S WABASH AVE 516 S NICHIGAN AVE 518 E 49TH ST 5213 S WABASH AVE 518 S MICHIGAN AVE 519 E GARFIELD BLVD 5551 S UNION AVE 5411 S INDIANA AVE 5411 S INDIANA AVE 5412 S PRAIRIE AVE 5125 S PRAIRIE AVE | Owned by City | RM-5 RM-5 RS-3 RS-3 RS-3 RT-4 B3-3 RM-5 RM-5 RM-5 RM-5 RM-5 RM-5 RM-5 RM-5 | 3 GRAND BOULEVARD 3 GRAND BOULEVARD 3 ENGLEWOOD 3 WASHINGTON PARK 3 FULLER PARK 3 GRAND BOULEVARD 3 GRAND BOULEVARD 3 GRAND BOULEVARD 3 DOUGLAS 3 FULLER PARK 3 FULLER PARK 3 GRAND BOULEVARD 3 GRAND BOULEVARD 4 SULLER PARK 3 WASHINGTON PARK 4 WASHINGTON PARK 5 WASHINGTON PARK 6 GRAND BOULEVARD 6 GRAND BOULEVARD 7 FULLER PARK 7 FULLER PARK 7 FULLER PARK 7 WASHINGTON PARK | Partially Verified Partially Verified Unverified Unveri | |
| 20-03-123-018-0000 20-03-03-019-0000 20-16-206-054-0000 20-16-206-054-0000 20-03-104-006-0000 20-03-104-006-0000 20-03-407-037-0000 17-34-306-032-0000 17-34-306-032-0000 17-34-306-033-0000 17-34-306-033-0000 17-34-306-038-0000 17-34-306-038-0000 17-34-306-038-0000 17-34-306-038-0000 17-34-309-04-09-000 20-04-03-005-0000 20-04-03-005-0000 20-04-03-005-0000 20-10-121-018-0000 20-10-121-018-0000 20-10-307-013-0000 20-10-307-013-0000 20-10-307-013-0000 20-10-308-005-0000 20-10-308-005-0000 20-10-308-005-0000 20-10-308-005-0000 20-10-308-005-0000 20-10-308-005-0000 20-10-301-048-0000 20-10-301-048-0000 20-10-301-048-0000 20-10-301-048-0000 20-10-301-048-0000 20-10-301-048-0000 20-10-314-004-0000 20-10-314-004-0000 20-10-314-004-0000 20-10-305-005-00000 20-10-305-005-00000 20-10-305-005-00000 20-10-305-005-00000 20-10-305-005-00000 20-10-305-005-00000 | 4247 S CALUMET AVE 4322 S PRAIRIE AVE 344 W 56TH PL 5266 S LAFAYETTE AVE 3940 S WELLS ST 307 E PERSHING RD 4436 S VINCENNES AVE 29 E 36TH PL 3656 S WABASH AVE 3660 S WABASH AVE 3660 S WABASH AVE 10 E 37TH ST 3651 S INDIANA AVE 215 W 43RD ST 4319 S WELLS ST 542 E 44TH PL 4734 S PRINCETON AVE 209 E 50TH ST 5037 S INDIANA AVE 5131 S CALUMET AVE 5131 S CALUMET AVE 5345 S STATE ST 4711 S CALUMET AVE 350 W GARFIELD BLVD 5422 S MICHIGAN AVE 315 W 48RH PL 5011 S SHELDS AVE 4810 S WABASH AVE 318 E 49TH ST 5213 S WABASH AVE 318 S AGRIFIELD BLVD 5351 S LINION AVE 5145 S WABASH AVE 5145 S WABASH AVE 5145 S WABASH AVE 5141 S INDIANA AVE 5155 S PRAIRIE AVE 5017 S PRAIRIE AVE 5143 S PRAIRIE AVE | Owned by City | RM-5 RM-5 RM-5 RS-3 RS-3 RT-4 B3-3 RM-5 RM-5 RM-5 RM-5 RM-5 RM-5 B3-1 RS-3 RT-4 RS-3 RM-5 B3-3 RT-4 RS-3 RM-5 RM-5 RM-5 RM-5 RM-5 RM-5 RM-5 RM-5 | 3 GRAND BOULEVARD 3 GRAND BOULEVARD 3 ENGLEWOOD 3 WASHINGTON PARK 3 FULLER PARK 3 GRAND BOULEVARD 3 GRAND BOULEVARD 3 DOUGLAS 3 FULLER PARK 3 FULLER PARK 3 GRAND BOULEVARD 3 GRAND BOULEVARD 3 WASHINGTON PARK 3 WASHINGTON PARK 3 WASHINGTON PARK 3 GRAND BOULEVARD 3 FULLER PARK 3 GRAND BOULEVARD 3 FULLER PARK 3 GRAND BOULEVARD 3 FULLER PARK 3 GRAND BOULEVARD 3 GRAND BOULEVARD 3 GRAND BOULEVARD 3 GRAND BOULEVARD 3 WASHINGTON PARK 3 GRAND BOULEVARD 3 WASHINGTON PARK 3 WASHINGTON PARK 3 GRAND BOULEVARD 3 WASHINGTON PARK 3 GRAND BOULEVARD | Partially Verified Partially Verified Unverified Unveri | |
| 20-03-123-018-0000 20-03-03-019-0000 20-16-206-054-0000 20-16-206-054-0000 20-04-201-017-0000 20-03-104-006-0000 20-03-407-037-0000 17-34-306-032-0000 17-34-306-033-0000 17-34-306-033-0000 17-34-306-033-0000 17-34-306-033-0000 17-34-306-033-0000 17-34-306-033-0000 17-34-306-035-0000 20-04-030-005-0000 20-04-030-05-0000 20-04-030-05-0000 20-01-121-018-0000 20-10-121-018-0000 20-10-306-027-0000 20-10-306-027-0000 20-10-306-007-0000 20-10-307-013-0000 20-10-307-013-0000 20-10-307-013-0000 20-10-307-013-0000 20-10-307-013-0000 20-10-307-013-0000 20-10-301-048-0000 20-10-310-048-0000 20-10-310-048-0000 20-10-311-048-0000 20-10-311-048-0000 20-10-311-048-0000 20-10-311-048-0000 20-10-311-048-0000 20-10-314-048-0000 20-10-314-048-0000 20-10-314-048-0000 20-10-314-048-0000 20-10-314-048-0000 20-10-314-048-0000 20-10-314-048-0000 20-10-314-048-0000 20-10-305-005-0000 | 4247 S CALUMET AVE 4322 S PRAIRIE AVE 344 W 56TH PL 526 S LAFAYETTE AVE 3940 S WELLS ST 307 E PERSHING RD 4436 S VINCENNES AVE 29 E 36TH PL 3656 S WABASH AVE 3660 S WABASH AVE 3660 S WABASH AVE 10 E 37TH ST 3651 S INDIANA AVE 215 W 43RD ST 4319 S WELLS ST 542 E 44TH PL 4734 S PRINCETON AVE 209 E 36TH ST 5037 S INDIANA AVE 5131 S CALUMET AVE 5131 S WABASH AVE 514 S SHELDS AVE 515 S WABASH AVE 516 S NICHIGAN AVE 518 E 49TH ST 5213 S WABASH AVE 518 S MICHIGAN AVE 519 E GARFIELD BLVD 5551 S UNION AVE 5411 S INDIANA AVE 5411 S INDIANA AVE 5412 S PRAIRIE AVE 5125 S PRAIRIE AVE | Owned by City | RM-5 RM-5 RS-3 RS-3 RS-3 RT-4 B3-3 RM-5 RM-5 RM-5 RM-5 RM-5 RM-5 RM-5 RM-5 | 3 GRAND BOULEVARD 3 GRAND BOULEVARD 3 ENGLEWOOD 3 WASHINGTON PARK 3 FULLER PARK 3 GRAND BOULEVARD 3 GRAND BOULEVARD 3 GRAND BOULEVARD 3 DOUGLAS 3 FULLER PARK 3 FULLER PARK 3 GRAND BOULEVARD 3 GRAND BOULEVARD 4 SULLER PARK 3 WASHINGTON PARK 4 WASHINGTON PARK 5 WASHINGTON PARK 6 GRAND BOULEVARD 6 GRAND BOULEVARD 7 FULLER PARK 7 FULLER PARK 7 FULLER PARK 7 WASHINGTON PARK | Partially Verified Partially Verified Unverified Unveri | |
| 20-03-123-018-0000 20-03-03-019-0000 20-16-206-054-0000 20-16-206-054-0000 20-04-201-017-0000 20-03-104-006-0000 20-03-104-006-0000 20-03-407-037-0000 17-34-306-032-0000 17-34-306-033-0000 17-34-306-033-0000 17-34-306-035-0000 17-34-306-046-0000 20-03-408-030-0000 20-03-408-030-0000 20-03-408-030-0000 20-03-408-030-0000 20-03-408-030-0000 20-10-121-018-0000 20-10-121-018-0000 20-10-306-007-0000 20-10-307-018-0000 20-10-309-018-0000 20-10-309-218-005-0000 20-10-105-002-0000 20-10-106-021-0000 20-10-106-021-0000 20-10-106-021-0000 20-10-301-034-0000 20-10-314-040-0000 20-10-314-040-0000 20-10-314-040-0000 20-10-314-040-0000 20-10-314-040-0000 20-10-304-038-0000 20-10-304-038-0000 20-10-304-038-0000 20-10-304-038-0000 20-10-304-038-0000 20-10-305-005-0000 20-10-305-005-0000 20-10-305-008-0000 20-10-305-008-0000 20-10-305-008-0000 20-10-305-008-0000 20-10-305-008-0000 20-10-305-029-0000 | 4247 S CALUMET AVE 4322 S PRAIRIE AVE 4322 S PRAIRIE AVE 3344 W 56TH PL 5526 S LAFAYETTE AVE 3940 S WELLS ST 307 E PERSHING RD 4436 S VINCENNES AVE 29 E 36TH PL 3666 S WABASH AVE 3666 S WABASH AVE 3666 S WABASH AVE 10 E 37TH ST 3651 S INDIANA AVE 215 W 43RD ST 4319 S WELLS ST 542 E 44TH PL 4734 S PRINCETON AVE 209 E 50TH ST 5037 S INDIANA AVE 5131 S CALUMET AVE 5345 S STATE ST 4711 S CALUMET AVE 5345 S STATE ST 542 E ANGHIGAN AVE 315 W ABASH AVE 315 W ABASH AVE 315 W ABASH AVE 5118 S MICHIGAN AVE 5118 S MICHIGAN AVE 5118 INDIANA AVE 5118 S PRAIRIE AVE 5133 S PRAIRIE AVE | Owned by City | RM-5 RM-5 RS-3 RS-3 RS-3 RT-4 B3-3 RM-5 RM-5 RM-5 RM-5 RM-5 RM-5 B3-1 RS-3 RT-4 RS-3 RM-5 B3-3 RM-5 B3-3 RM-5 RM-5 RM-5 RM-5 RM-5 RM-5 RM-5 RM-5 | 3 GRAND BOULEVARD 3 GRAND BOULEVARD 3 GRAND BOULEVARD 3 FULLER PARK 3 FULLER PARK 3 DOUGLAS 3 FULLER PARK 3 GRAND BOULEVARD 3 WASHINGTON PARK 3 WASHINGTON PARK 3 WASHINGTON PARK 3 WASHINGTON PARK 3 FULLER PARK 3 GRAND BOULEVARD 3 GRAND BOULEVARD 3 GRAND BOULEVARD 3 GRAND BOULEVARD 3 WASHINGTON PARK | Partially Verified Partially Verified Unverified | |
| 20-03-123-018-0000 20-03-03-019-0000 20-16-206-054-0000 20-16-206-054-0000 20-04-201-017-0000 20-03-104-006-0000 20-03-407-037-0000 17-34-306-032-0000 17-34-306-033-0000 17-34-306-033-0000 17-34-306-033-0000 17-34-306-033-0000 17-34-306-033-0000 17-34-309-0000 20-04-403-005-0000 20-04-403-005-0000 20-04-403-005-0000 20-04-403-005-0000 20-10-121-005-0000 20-10-121-018-0000 20-10-306-007-0000 20-10-306-007-0000 20-10-306-007-0000 20-10-306-007-0000 20-10-306-007-0000 20-10-307-013-0000 20-10-307-013-0000 20-10-307-013-0000 20-10-301-0309-0000 20-10-301-0309-0000 20-10-301-0309-0000 20-10-301-0309-0000 20-10-301-0309-0000 20-10-301-0309-0000 20-10-301-0309-0000 20-10-301-0309-0000 20-10-301-0309-0000 20-10-301-0309-0000 20-10-301-0305-00000 20-10-305-005-00000 20-10-305-005-00000 20-10-305-005-00000 20-10-305-005-00000 20-10-305-005-00000 20-10-305-005-00000 20-10-305-005-00000 20-10-305-005-0000000 20-10-305-005-000000000000000000000000000 | 4247 S CALUMET AVE 4322 S PRAIRIE AVE 344 W 56TH PL 526 S LAFAYETTE AVE 3940 S WELLS ST 307 E PERSHING RD 4436 S VINCENNES AVE 29 E 36TH PL 3656 S WABASH AVE 3660 S WABASH AVE 3660 S WABASH AVE 10 E 37TH ST 3651 S INDIANA AVE 215 W 43RD ST 4319 S WELLS ST 542 E 44TH PL 5037 S INDIANA AVE 5037 S INDIANA AVE 5131 S CALUMET AVE 5037 S INDIANA AVE 5131 S CALUMET AVE 5131 S WABASH AVE 5131 S WABASH AVE 5131 S WABASH AVE 5131 S WABASH AVE 5131 S INDIANA AVE 5131 S INDIANA AVE 5131 S INDIANA AVE 5131 S PRAIRIE AVE 5131 S PRAIRIE AVE 5131 S PRAIRIE AVE | Owned by City | RM-5 RM-5 RS-3 RS-3 RS-3 RT-4 B3-3 RM-5 RM-5 RM-5 RM-5 RM-5 RM-5 RM-5 RM-5 | 3 GRAND BOULEVARD 3 GRAND BOULEVARD 3 ENGLEWOOD 3 WASHINGTON PARK 3 FULLER PARK 3 GRAND BOULEVARD 3 GRAND BOULEVARD 3 DOUGLAS 3 FULLER PARK 3 FULLER PARK 3 GRAND BOULEVARD 3 GRAND BOULEVARD 3 GRAND BOULEVARD 4 WASHINGTON PARK 5 WASHINGTON PARK 5 WASHINGTON PARK 6 GRAND BOULEVARD 7 FULLER PARK 7 FULLER PARK 7 FULLER PARK 7 FULLER PARK 8 GRAND BOULEVARD 9 GRAND BOULEVARD 9 GRAND BOULEVARD 10 GRAND BOULEVARD 11 WASHINGTON PARK 12 WASHINGTON PARK 13 WASHINGTON PARK 13 WASHINGTON PARK 14 WASHINGTON PARK 15 WASHINGTON PARK 16 WASHINGTON PARK 17 WASHINGTON PARK 18 WASHINGTON PARK 1 | Partially Verified Partially Verified Unverified Unveri | |
| 20-03-123-018-0000 20-03-03-019-0000 20-16-206-054-0000 20-16-206-054-0000 20-03-104-006-0000 20-03-104-006-0000 20-03-407-037-0000 17-34-306-032-0000 17-34-306-032-0000 17-34-306-033-0000 17-34-306-033-0000 17-34-306-038-0000 17-34-306-038-0000 17-34-306-038-0000 17-34-306-038-0000 17-34-309-04-09-0000 20-04-03-008-0000 20-04-03-008-0000 20-03-408-027-0000 20-10-121-018-0000 20-10-121-018-0000 20-10-307-013-0000 20-10-307-013-0000 20-10-307-013-0000 20-10-308-010-308-0000 20-10-308-010-308-0000 20-10-308-010-308-0000 20-10-308-018-018-0000 20-10-308-018-018-0000 20-10-308-018-018-0000 20-10-308-018-0000 20-10-308-018-0000 20-10-308-018-0000 20-10-308-018-0000 20-10-308-018-0000 20-10-314-004-0000 20-10-314-004-0000 20-10-314-004-0000 20-10-315-008-0000 20-10-308-008-0000 20-10-308-008-0000 20-10-308-008-0000 20-10-308-008-0000 20-10-308-008-0000 20-10-308-008-0000 20-10-308-008-0000 20-10-308-008-0000 20-10-308-008-0000 20-10-308-008-0000 20-10-308-008-0000 20-10-308-008-0000 20-10-308-008-0000 20-10-308-008-0000 20-10-308-008-0000 20-10-308-008-0000 20-10-308-008-0000 20-10-308-008-0000 20-10-308-008-0000 20-10-308-008-0000 20-10-308-008-0000 20-10-308-008-0000 20-10-308-008-0000 20-10-308-008-0000 20-10-308-008-0000 20-10-308-008-0000 20-10-308-008-0000 20-10-308-008-0000 20-10-308-008-0000 20-10-308-008-0000 20-10-308-008-0000 20-10-308-008-0000 20-10-308-008-0000 20-10-308-008-0000 20-10-308-008-0000 20-10-308-008-0000 20-10-308-008-0000 20-10-308-008-0000 20-10-308-008-0000 20-10-308-008-0000 20-10-308-008-0000 20-10-308-008-0000 20-10-308-008-0000 20-10-308-008-0000 20-10-308-008-0000 20-10-308-008-0000 20-10-308-008-0000 20-10-308-008-0000 20-10-308-008-0000 20-10-308-008-0000 20-10-308-008-0000 20-10-308-008-0000 20-10-308-008-0000 20-10-308-008-0000 20-10-308-008-0000 20-10-308-008-0000 20-10-308-008-0000 20-10-308-008-0000 20-10-308-008-0000 20-10-308-008-0000 20-10-308-008-0000 20-10-308-008-0000 20-10-308-008-0000 20-10-308-008-0000 | 4247 S CALUMET AVE 4322 S PRAIRIE AVE 344 W 56TH PL 5265 LAFAYETTE AVE 3940 S WELLS ST 307 E PERSHING RD 4436 S VINCENNES AVE 29 E 36TH PL 3656 S WABASH AVE 3660 S WABASH AVE 3660 S WABASH AVE 10 E 37TH ST 3651 S INDIANA AVE 215 W 43RD ST 4319 S WELLS ST 542 E 44TH PL 4734 S PRINCETON AVE 209 E 50TH ST 5037 S INDIANA AVE 5131 S CALUMET AVE 5131 S CALUMET AVE 5345 S STATE ST 4711 S CALUMET AVE 350 W GARFIELD BLVD 5422 S MICHIGAN AVE 315 W 48TH PL 5011 S SHELDS AVE 4810 S WABASH AVE 315 W ABASH AVE 5135 S WABASH AVE 5135 S WABASH AVE 5135 S WABASH AVE 5141 S INDIANA AVE 5158 S WABASH AVE 5141 S INDIANA AVE 5159 S PRAIRIE AVE 5143 S PRAIRIE AVE 5143 S PRAIRIE AVE 5143 S PRAIRIE AVE 5145 S PRAIRIE AVE | Owned by City | RM-5 RM-5 RM-5 RS-3 RS-3 RT-4 B3-3 RM-5 RM-5 RM-5 RM-5 RM-5 RM-5 B3-1 RS-3 RT-4 RS-3 RM-5 B3-3 RT-4 RS-3 RM-5 RM-5 RM-5 RM-5 RM-5 RM-5 RM-5 RM-5 | 3 GRAND BOULEVARD 3 GRAND BOULEVARD 3 GRAND BOULEVARD 3 WASHINGTON PARK 3 FULLER PARK 3 DOUGLAS 3 FULLER PARK 3 FULLER PARK 3 GRAND BOULEVARD 3 GRAND BOULEVARD 3 GRAND BOULEVARD 3 WASHINGTON PARK 3 WASHINGTON PARK 3 WASHINGTON PARK 3 WASHINGTON PARK 3 FULLER PARK 3 WASHINGTON PARK 3 GRAND BOULEVARD | Partially Verified Partially Verified Unverified Unveri | - 1/21/1970 - 1 |
| 20-03-123-018-0000 20-03-03-019-0000 20-16-206-054-0000 20-16-206-054-0000 20-04-201-017-0000 20-03-104-006-0000 20-03-107-0000 21-03-104-006-0000 21-03-106-03-0000 21-33-306-033-0000 21-33-306-033-0000 21-33-306-033-0000 21-33-306-033-0000 21-33-306-035-0000 20-03-408-030-0000 20-03-408-030-0000 20-03-408-030-0000 20-03-408-030-0000 20-03-10-10-10-0000 20-10-121-018-0000 20-10-121-018-0000 20-10-307-013-0000 20-10-307-013-0000 20-10-307-013-0000 20-10-309-015-010-0000 20-10-106-0021-0000 20-10-106-0021-0000 20-10-106-0021-0000 20-10-110-029-0000 20-10-131-031-03000 20-10-311-034-038-0000 20-10-318-032-0000 20-10-314-048-0000 20-10-314-048-0000 20-10-318-032-0000 20-10-314-048-0000 20-10-316-0000 20-10-316-0000 20-10-316-0000 20-10-305-005-0000 20-10-305-005-0000 20-10-305-005-0000 20-10-305-005-0000 20-10-305-005-0000 20-10-305-005-0000 20-10-305-005-0000 20-10-305-005-0000 20-10-316-0000 20-10-316-0000 20-10-316-0000 20-10-305-005-0000 20-10-305-005-0000 20-10-305-005-0000 20-10-305-005-0000 20-10-305-005-0000 20-10-305-005-0000 20-10-316-0000 20-00000 20-10-316-000000 20-10-316-00000 20-10-316-00000 20-10-316-0000000 20-10-305-005-00000 20-10-305-005-00000 20-10-305-005-00000 20-10-305-005-0000 | 4247 S CALUMET AVE 4322 S PRAIRIE AVE 344 W 56TH PL 5256 S LAFAYETTE AVE 3940 S WELLS ST 307 E PERSHING RD 4436 S VINCENNES AVE 29 E 36TH PL 3666 S WABASH AVE 3660 S WABASH AVE 3660 S WABASH AVE 10 E 37TH ST 3651 S INDIANA AVE 215 W 43RD ST 4319 S WELLS ST 542 E 44TH PL 4734 S PRINCETON AVE 209 E 50TH ST 5037 S INDIANA AVE 5131 S CALUMET AVE 5345 S STATE ST 4711 S CALUMET AVE 5345 S STATE ST 4711 S CALUMET AVE 350 W GARFIELD BLVD 5422 S MICHIGAN AVE 315 W 48RH PL 5011 S SHIELDS AVE 4810 S WABASH AVE 318 E 49TH ST 513 S WABASH AVE 5168 S MICHIGAN AVE 5129 E GARFIELD BLVD 5351 S UNION AVE 5118 S INDIANA AVE 5129 S PRAIRIE AVE 5143 S PRAIRIE AVE 5143 S PRAIRIE AVE 5143 S PRAIRIE AVE 5143 S PRAIRIE AVE 5145 S PRAIRIE AVE 5145 S PRAIRIE AVE 5215 S PRAIRIE AVE | Owned by City | RM-5 RM-5 RM-5 RS-3 RS-3 RT-4 B3-3 RM-5 RM-5 RM-5 RM-5 RM-5 RM-5 B3-1 RS-3 RT-4 RS-3 RM-5 B3-1 RS-3 RT-4 RS-3 RT-4 RM-5 RM-5 RM-5 RM-5 RM-5 RM-5 RM-5 RM-5 | 3 GRAND BOULEVARD 3 GRAND BOULEVARD 3 GRAND BOULEVARD 3 FULLER PARK 3 FULLER PARK 3 DOUGLAS 3 FULLER PARK 3 GRAND BOULEVARD 4 GRAND BOULEVARD 5 GRAND BOULEVARD 5 GRAND BOULEVARD 6 GRAND BOULEVARD 7 GRAND BOULEVARD | Partially Verified Partially Verified Unverified Unveri | |
| 20-03-123-018-0000 20-03-03-019-0000 20-16-206-054-0000 20-16-206-054-0000 20-04-201-017-0000 20-03-104-006-0000 20-03-107-0000 21-03-107-0000 21-03-108-0000 21-03-108-03-0000 21-03-108-03-0000 21-03-108-03-0000 21-03-108-03-0000 21-03-108-03-0000 20-03-108-0000 20-03-108-0000 20-03-108-0000 20-03-108-0000 20-10-121-018-0000 20-10-121-018-0000 20-10-130-0000 20-10-131-0000 20-10-131-0000 20-10-131-0000 20-10-131-0000 20-10-131-0000 20-10-131-0000 20-10-131-0000 20-10-131-0000 20-10-131-0000 20-10-131-00000 20-10-131-0000 20-10-131-0000 20-10-131-0000 20-10-301-038-0000 20-10-301-038-0000 20-10-301-038-0000 20-10-301-038-0000 20-10-301-038-0000 20-10-301-038-0000 20-10-301-038-0000 20-10-301-038-0000 20-10-301-038-0000 20-10-301-034-038-0000 20-10-305-008-0000 20-10-305-008-0000 20-10-305-008-0000 20-10-305-008-0000 20-10-305-008-0000 20-10-305-008-0000 20-03-316-030-0000 20-03-316-030-0000 20-03-316-030-0000 20-03-316-030-0000 20-03-316-030-0000 20-03-316-030-0000 20-03-316-030-0000 20-03-316-030-0000 20-03-316-030-0000 20-03-222-072-0000 | 4247 S CALUMET AVE 4322 S PRAIRIE AVE 344 W 56TH PL 526 S LAFAYETTE AVE 3940 S WELLS ST 307 E PERSHING RD 4436 S VINCENNES AVE 29 E 36TH PL 3656 S WABASH AVE 3660 S WABASH AVE 3660 S WABASH AVE 10 E 37TH ST 3651 S INDIANA AVE 215 W 43RD ST 4319 S WELLS ST 542 E 44TH PL 4734 S PRINCETON AVE 209 E 50TH ST 5037 S INDIANA AVE 5131 S CALUMET AVE 5138 S CALUMET AVE 5138 S CALUMET AVE 5139 S WABASH AVE 315 W 48TH PL 5011 S SHIELDS AVE 411 S INDIANA AVE 515 S WABASH AVE 516 S MICHIGAN AVE 517 S SHIELDS AVE 518 S MICHIGAN AVE 518 S MCHIGAN AVE 519 E GARFIELD BLVD 5411 S INDIANA AVE 519 E GARFIELD BLVD 5415 S PRAIRIE AVE 5411 S INDIANA AVE 519 F GARFIELD BLVD 5415 S PRAIRIE AVE 5411 S INDIANA AVE 5411 S INDIANA AVE 5412 S PRAIRIE AVE 5413 S PRAIRIE AVE 5413 S PRAIRIE AVE 5413 S PRAIRIE AVE 5413 S WABASH AVE | Owned by City Ow | RM-5 RM-5 RM-5 RS-3 RS-3 RT-4 B3-3 RM-5 RM-5 RM-5 RM-5 RM-5 RM-5 B3-1 RS-3 RT-4 RS-3 RM-5 B3-3 RM-5 B3-3 RM-5 RM-5 RM-5 RM-5 RM-5 RM-5 RM-5 RM-5 | 3 GRAND BOULEVARD 3 GRAND BOULEVARD 3 ENGLEWOOD 3 WASHINGTON PARK 3 FULLER PARK 3 GRAND BOULEVARD 3 GRAND BOULEVARD 3 GRAND BOULEVARD 3 DOUGLAS 3 FULLER PARK 3 FULLER PARK 3 GRAND BOULEVARD 3 GRAND BOULEVARD 3 GRAND BOULEVARD 3 WASHINGTON PARK 3 WASHINGTON PARK 3 WASHINGTON PARK 3 FULLER PARK 3 FULLER PARK 3 FULLER PARK 3 FULLER PARK 3 GRAND BOULEVARD 3 WASHINGTON PARK | Partially Verified Partially Verified Unverified | |
| 20-03-123-018-0000 20-03-03-019-0000 20-16-206-054-0000 20-16-206-054-0000 20-04-201-017-0000 20-03-104-006-0000 20-03-407-037-0000 17-34-306-032-0000 17-34-306-033-0000 17-34-306-033-0000 17-34-306-033-0000 17-34-306-033-0000 17-34-309-040-0000 20-04-403-005-0000 20-04-403-005-0000 20-04-403-005-0000 20-10-121-018-0000 20-10-121-018-0000 20-10-306-022-0000 20-10-306-022-0000 20-10-306-022-0000 20-10-306-021-0000 20-10-306-021-0000 20-10-306-021-0000 20-10-309-031-0000 20-10-301-036-0000 20-10-301-036-0000 20-10-301-036-0000 20-10-301-036-0000 20-10-301-036-0000 20-10-301-036-0000 20-10-301-036-0000 20-10-301-036-0000 20-10-301-036-0000 20-10-301-036-0000 20-10-301-036-00000 20-10-301-036-000-0000 20-10-305-005-0000 20-10-305-005-0000 20-10-305-005-0000 20-10-305-005-0000 20-10-305-005-0000 20-10-305-005-0000 20-10-305-005-0000 20-10-305-005-0000 20-10-110-009-0000 20-10-305-005-0000 20-10-305-005-0000 20-10-305-005-0000 20-10-305-005-0000 20-10-305-005-0000 20-10-305-005-0000 20-10-305-005-0000 20-10-305-005-0000 20-10-305-005-0000 20-10-305-005-0000 20-10-305-005-0000 20-10-305-005-0000 20-10-305-005-0000 20-10-305-005-0000 20-10-305-005-0000 20-10-305-005-0000 20-10-305-005-0000 20-10-305-005-0000 20-10-305-005-0000 20-10-305-005-0000 20-10-305-005-0000 20-10-305-005-0000 20-10-305-005-0000 20-10-305-005-0000 20-10-305-005-0000 20-10-305-005-0000 20-10-305-005-0000 20-10-305-005-0000 20-10-305-005-0000 20-10-305-005-0000 20-10-305-005-0000 20-10-305-005-0000 20-10-305-005-0000 20-10-305-005-0000 20-10-305-005-0000 20-10-305-005-0000 20-10-305-005-0000 20-10-305-005-0000 20-10-305-005-0000 20-10-305-005-0000 20-10-305-005-0000 20-10-305-005-0000 20-10-305-005-0000 20-10-305-005-0000 20-10-305-005-0000 20-10-305-005-0000 20-10-305-005-0000 20-10-305-005-0000 20-10-305-005-0000 20-10-305-005-0000 20-10-305-005-0000 20-10-305-005-0000 20-10-305-005-0000 20-10-305-005-0000 20-10-305-005-0000 20-10-305-005-0000 20-10-305-005-0000 20-10-305-005-0000 20-10-305-005-0000 | 4247 S CALUMET AVE 4322 S PRAIRIE AVE 344 W 56TH PL 526 S LAFAYETTE AVE 3940 S WELLS ST 307 E PERSHING RD 4436 S VINCENNES AVE 29 E 36TH PL 3656 S WABASH AVE 3660 S WABASH AVE 3660 S WABASH AVE 10 E 37TH ST 3651 S INDIANA AVE 215 W 43RD ST 4319 S WELLS ST 542 E 44TH PL 4734 S PRINCETON AVE 209 E 50TH ST 5037 S INDIANA AVE 5131 S CALUMET AVE 5345 S TATE ST 4711 S CALUMET AVE 5345 S TATE ST 547 E 44TH PL 511 S SHIELDS AVE 4810 S WABASH AVE 5135 C ALUMET AVE 5131 S CALUMET AVE 5131 S CALUMET AVE 5135 S WABASH AVE 315 W 48TH PL 5011 S SHIELDS AVE 4810 S WABASH AVE 318 E 49TH ST 513 S WABASH AVE 318 E 49TH ST 513 S WABASH AVE 5135 S PRAIRIE AVE 5135 PRAIRIE AVE 5135 PRAIRIE AVE 5137 S PRAIRIE AVE 5137 S PRAIRIE AVE 5138 S PRAIRIE AVE 5131 S PRAIRIE AVE 5131 S PRAIRIE AVE 5131 S PRAIRIE AVE 5141 S INDIANA AVE 5152 S PRAIRIE AVE 5143 S PRAIRIE AVE 5153 S PRAIRIE AVE 5153 S PRAIRIE AVE 5153 S PRAIRIE AVE 5151 S WABASH AVE 5152 S PRAIRIE AVE 5152 S WABASH AVE 5152 S PRAIRIE AVE 5153 S PRAIRIE AVE 5153 S PRAIRIE AVE 5154 S WELLS ST 5021 S WABLS ST 5031 S WABLS ST 5031 S WABLS ST 5031 S WABLS ST 5032 S WABLS ST 5031 S WABLS ST 5032 S WABLS ST 5033 S WABLS ST 5034 S WABLS ST 5034 S WABLS ST 5035 S WABLS ST 5031 S WABLS ST 5031 S WABLS ST | Owned by City | RM-5 RM-5 RM-5 RS-3 RS-3 RT-4 B3-3 RM-5 RM-5 RM-5 RM-5 RM-5 RM-5 RM-5 RM-5 | 3 GRAND BOULEVARD 3 GRAND BOULEVARD 3 ENGLEWOOD 3 WASHINGTON PARK 3 FULLER PARK 3 GRAND BOULEVARD 3 GRAND BOULEVARD 3 DOUGLAS 3 FULLER PARK 3 GRAND BOULEVARD 3 GRAND BOULEVARD 3 GRAND BOULEVARD 3 WASHINGTON PARK 3 WASHINGTON PARK 3 WASHINGTON PARK 3 FULLER PARK 3 FULLER PARK 3 FULLER PARK 3 GRAND BOULEVARD 3 GRAND BOULEVARD 3 GRAND BOULEVARD 3 GRAND BOULEVARD 3 WASHINGTON PARK 4 WASHINGTON PARK 5 FULLER PARK 5 WASHINGTON PARK 6 GRAND BOULEVARD 7 WASHINGTON PARK 7 WASHINGTON PARK 8 WASHINGTON PARK 9 WASHINGTON PARK 9 WASHINGTON PARK 10 WASHINGTON PARK 10 WASHINGTON PARK 11 WASHINGTON PARK 12 WASHINGTON PARK 13 WASHINGTON PARK 14 GRAND BOULEVARD 15 GRAND BOULEVARD 16 GRAND BOULEVARD 17 WASHINGTON PARK 18 GRAND BOULEVARD 18 GRAND BOULEVARD 18 GRAND BOULEVARD 19 GRAND BOULEVARD 19 GRAND BOULEVARD 19 GRAND BOULEVARD 10 GRAND BOULEVARD 10 GRAND BOULEVARD 10 GRAND BOULEVARD 10 GRAND BOULEVARD 11 GRAND BOULEVARD 12 GRAND BOULEVARD 13 GRAND BOULEVARD 14 GRAND BOULEVARD 15 GRAND BOULEVARD 16 GRAND BOULEVARD 17 GRAND BOULEVARD 18 GRAND BOULEVARD | Partially Verified Partially Verified Unverified | |
| 20-03-123-018-0000 20-03-03-019-0000 20-16-206-054-0000 20-16-206-054-0000 20-16-206-054-0000 20-03-104-006-0000 20-03-407-037-0000 17-34-306-032-0000 17-34-306-032-0000 17-34-306-033-0000 17-34-306-035-0000 17-34-306-035-0000 17-34-306-035-0000 17-34-306-036-0000 20-03-408-027-0000 20-03-408-027-0000 20-03-408-027-0000 20-10-121-018-0000 20-10-121-018-0000 20-10-121-018-0000 20-10-307-018-0000 20-10-307-018-0000 20-10-307-018-0000 20-10-307-018-0000 20-10-308-018-018-018-018-018-018-018-018-018-0 | 4247 S CALUMET AVE 4322 S PRAIRIE AVE 344 W 56TH PL 5256 S LAFAYETTE AVE 3940 S WELLS ST 307 E PERSHING RD 4436 S VINCENNES AVE 29 E 36TH PL 3666 S WABASH AVE 3660 S WABASH AVE 3660 S WABASH AVE 10 E 37TH ST 3651 S INDIANA AVE 215 W 43RD ST 4319 S WELLS ST 42 E 44TH PL 4734 S PRINCETON AVE 209 E 50TH ST 5037 S INDIANA AVE 5131 S CALUMET AVE 5345 S STATE ST 4711 S CALUMET AVE 5345 S STATE ST 4711 S CALUMET AVE 350 W GARFIELD BLVD 5422 S MICHIGAN AVE 315 W 48RS HP P 5011 S SHIELDS AVE 4810 S WABASH AVE 318 E 49TH ST 513 S VABASH AVE 5168 S MICHIGAN AVE 5125 S WABASH AVE 5168 S MICHIGAN AVE 517 S PRAIRIE AVE | Owned by City | RM-5 RM-5 RM-5 RS-3 RS-3 RT-4 B3-3 RM-5 RM-5 RM-5 RM-5 RM-5 RM-5 B3-1 RS-3 RT-4 RS-3 RM-5 B3-1 RS-3 RT-4 RS-3 RT-4 RS-3 RM-5 RM-5 RM-5 RM-5 RM-5 RM-5 RM-5 RM-5 | 3 GRAND BOULEVARD 3 GRAND BOULEVARD 3 GRAND BOULEVARD 3 ENGLEWOOD 3 WASHINGTON PARK 3 FULLER PARK 3 GRAND BOULEVARD 3 DOUGLAS 3 FULLER PARK 3 FULLER PARK 3 GRAND BOULEVARD 3 GRAND BOULEVARD 3 GRAND BOULEVARD 3 GRAND BOULEVARD 3 WASHINGTON PARK 3 WASHINGTON PARK 3 WASHINGTON PARK 3 FULLER PARK 3 WASHINGTON PARK 3 GRAND BOULEVARD 3 GRAND BOULEVARD 3 GRAND BOULEVARD 3 GRAND BOULEVARD 3 FULLER PARK 3 WASHINGTON PARK | Partially Verified Partially Verified Unverified Unveri | |
| 20-03-123-018-0000 20-03-03-019-0000 20-16-206-054-0000 20-16-206-054-0000 20-04-201-017-0000 20-03-104-006-0000 20-03-407-037-0000 17-34-306-032-0000 17-34-306-033-0000 17-34-306-033-0000 17-34-306-033-0000 17-34-306-033-0000 17-34-306-033-0000 17-34-306-039-0000 20-04-403-005-0000 20-04-403-005-0000 20-04-403-005-0000 20-01-121-005-0000 20-10-121-018-0000 20-10-121-018-0000 20-10-306-007-0000 20-10-306-007-0000 20-10-306-007-0000 20-10-306-007-0000 20-10-306-007-0000 20-10-306-007-0000 20-10-306-007-0000 20-10-306-007-0000 20-10-306-007-0000 20-10-306-007-0000 20-10-306-007-0000 20-10-306-007-0000 20-10-306-007-0000 20-10-306-007-0000 20-10-306-007-0000 20-10-306-007-0000 20-10-306-008-0000 20-10-306-008-0000 20-10-305-008-0000 20-10-305-008-0000 20-10-305-008-0000 20-10-305-008-0000 20-10-305-008-0000 20-10-305-008-0000 20-10-305-008-0000 20-10-316-030-0000 20-10-316-030-0000 20-10-316-030-0000 20-10-316-030-0000 20-03-316-030-0000 20-03-316-030-0000 20-03-314-018-0000 20-03-314-018-0000 20-03-314-018-0000 20-03-314-018-0000 20-03-314-018-0000 20-03-314-018-0000 20-03-314-018-0000 20-03-314-018-0000 20-03-314-018-0000 20-03-314-018-0000 20-03-314-018-0000 20-03-314-018-0000 20-03-314-018-0000 | 4247 S CALUMET AVE 4322 S PRAIRIE AVE 344 W 56TH PL 526 S LAFAYETTE AVE 3940 S WELLS ST 307 E PERSHING RD 4436 S VINCENNES AVE 29 E 36TH PL 3656 S WABASH AVE 3660 S WABASH AVE 3660 S WABASH AVE 10 E 37TH ST 3651 S INDIANA AVE 215 W 43RD ST 4319 S WELLS ST 542 E 44TH PL 4734 S PRINCETON AVE 209 E 50TH ST 5037 S INDIANA AVE 5131 S CALUMET AVE 5131 S WABASH AVE 315 W 48TH PL 5011 S SHIELDS AVE 4810 S WABASH AVE 315 E 49TH ST 5135 WABASH AVE 5168 S MICHIGAN AVE 519 E GARFIELD BLVD 5415 SINDIANA AVE 519 E GARFIELD BLVD 5415 INDIANA AVE 519 F GARFIELD BLVD 5415 S PRAIRIE AVE 5131 S PRAIRIE AVE 5131 S PRAIRIE AVE 5131 S PRAIRIE AVE 5143 S PRAIRIE AVE 5143 S PRAIRIE AVE 5143 S PRAIRIE AVE 5145 S PRAIRIE AVE 5151 S WABASH AVE 5151 S WABASH AVE 5165 S WELLS ST 5021 S WABASH AVE 5165 S WELLS ST 5021 S WABASH AVE 5165 S WELLS ST 5021 S WABASH AVE 5175 PRAIRIE AVE 5175 S PRAIRIE AVE | Owned by City | RM-5 RM-5 RS-3 RS-3 RS-3 RS-3 RM-5 RM-5 RM-5 RM-5 RM-5 RM-5 RM-5 RM-5 | 3 GRAND BOULEVARD 3 GRAND BOULEVARD 3 ENGLEWOOD 3 WASHINGTON PARK 3 FULLER PARK 3 GRAND BOULEVARD 3 GRAND BOULEVARD 3 GRAND BOULEVARD 3 DOUGLAS 3 FULLER PARK 3 GRAND BOULEVARD 3 WASHINGTON PARK 3 WASHINGTON PARK 3 FULLER PARK 3 FULLER PARK 3 FULLER PARK 3 GRAND BOULEVARD 3 WASHINGTON PARK 3 GRAND BOULEVARD 3 FULLER PARK 3 GRAND BOULEVARD | Partially Verified Partially Verified Unverified Unveri | |
| 20-03-123-018-0000 20-03-03-018-0000 20-16-206-054-0000 20-16-206-054-0000 20-03-104-006-0000 20-03-104-006-0000 20-03-407-037-0000 17-34-306-032-0000 17-34-306-033-0000 17-34-306-033-0000 17-34-306-038-0000 17-34-306-038-0000 17-34-306-038-0000 17-34-306-046-0000 17-34-309-044-0000 20-04-403-008-0000 20-04-403-008-0000 20-04-10-108-0000 20-10-121-018-0000 20-10-121-018-0000 20-10-306-007-0000 20-10-306-007-0000 20-10-306-007-0000 20-10-306-007-0000 20-10-306-007-0000 20-10-306-007-0000 20-10-306-007-0000 20-10-306-007-0000 20-10-306-007-0000 20-10-306-007-0000 20-10-306-007-0000 20-10-306-007-0000 20-10-306-007-0000 20-10-306-007-0000 20-10-306-007-0000 20-10-306-007-0000 20-10-306-007-0000 20-10-306-007-0000 20-10-306-007-0000 20-10-308-008-0000 20-10-308-008-0000 20-10-308-008-0000 20-10-308-008-0000 20-10-308-008-0000 20-10-308-008-0000 20-10-308-008-0000 20-10-308-008-0000 20-10-308-008-0000 20-10-308-008-0000 20-10-308-008-0000 20-10-308-008-0000 20-10-308-008-0000 20-10-308-008-0000 20-10-308-008-0000 20-10-308-008-0000 20-10-308-008-0000 20-10-308-008-0000 20-10-308-008-0000 20-10-308-008-0000 20-10-308-008-0000 20-10-308-008-0000 20-10-308-008-0000 20-10-308-008-0000 20-10-308-008-0000 20-10-308-008-0000 20-10-308-008-0000 20-10-308-008-0000 20-10-308-008-0000 20-10-308-008-0000 20-10-308-008-0000 20-10-308-008-0000 20-10-308-008-0000 20-10-308-008-0000 20-10-308-008-0000 20-10-308-008-0000 20-10-308-008-0000 20-10-308-008-0000 20-10-308-008-0000 20-10-308-008-0000 20-10-308-008-0000 20-10-308-008-0000 20-10-308-008-0000 20-10-308-008-0000 20-10-308-008-0000 20-10-308-008-0000 20-10-308-008-0000 20-10-308-008-0000 20-10-308-008-0000 20-10-308-008-0000 20-10-308-008-0000 20-10-308-008-0000 20-10-308-008-0000 20-10-308-008-0000 20-10-308-008-0000 20-10-308-008-0000 20-10-308-008-0000 20-10-308-008-0000 20-10-308-008-0000 20-10-308-008-0000 20-10-308-008-0000 20-10-308-008-0000 20-10-308-008-0000 20-10-308-008-0000 20-10-308-008-0000 20-10-308-008-0000 20-10-308-008-0000 20-10-308-008-0000 20-10-308-008-0 | 4247 S CALUMET AVE 4322 S PRAIRIE AVE 344 W 56TH PL 526 S LAFAYETTE AVE 3940 S WELLS ST 307 E PERSHING RD 4436 S VINCENNES AVE 29 E 36TH PL 3656 S WABASH AVE 3660 S WABASH AVE 3660 S WABASH AVE 3661 S WABASH AVE 10 E 37TH ST 3651 S INDIANA AVE 215 W 43RD ST 4319 S WELLS ST 542 E 44TH PL 4734 S PRINCETON AVE 209 E 50TH ST 5037 S INDIANA AVE 5131 S CALUMET AVE 5345 S TATE ST 4711 S CALUMET AVE 5345 S TATE ST 547 S WABASH AVE 350 W GARFIELD BLVD 5422 S MICHIGAN AVE 315 W 48TH PL 5011 S SHIELDS AVE 4810 S WABASH AVE 318 E 45TH ST 5213 S WABASH AVE 318 E 45TH ST 5213 S WABASH AVE 5135 S PRAIRIE AVE 5237 S PRAIRIE AVE 5237 S PRAIRIE AVE 5237 S PRAIRIE AVE 5231 S WABASH AVE 5133 PRAIRIE AVE 5231 S PRAIRIE AVE 5237 S PRAIRIE AVE 5231 S WABASH AVE 5133 PRAIRIE AVE 5231 S WELLS ST 5021 S WABASH AVE 4254 S WABASH AVE 4254 S WABASH AVE | Owned by City | RM-5 RM-5 RM-5 RS-3 RS-3 RS-3 RM-5 RM-5 RM-5 RM-5 RM-5 RM-5 RM-5 B3-1 RS-3 RT-4 RS-3 RM-5 B3-1 RS-3 RT-4 RS-3 RM-5 RM-5 RM-5 RM-5 RM-5 RM-5 RM-5 RM-5 | 3 GRAND BOULEVARD 3 GRAND BOULEVARD 3 ENGLEWOOD 3 WASHINGTON PARK 3 FULLER PARK 3 GRAND BOULEVARD 3 GRAND BOULEVARD 3 DOUGLAS 3 FULLER PARK 3 GRAND BOULEVARD 3 GRAND BOULEVARD 3 GRAND BOULEVARD 3 WASHINGTON PARK 3 WASHINGTON PARK 3 WASHINGTON PARK 3 FULLER PARK 3 GRAND BOULEVARD 3 GRAND BOULEVARD 3 GRAND BOULEVARD 3 GRAND BOULEVARD 3 WASHINGTON PARK 4 WASHINGTON PARK 5 FULLER PARK 6 GRAND BOULEVARD 7 WASHINGTON PARK 8 WASHINGTON PARK 9 WASHINGTON PARK 9 WASHINGTON PARK 10 WASHINGTON PARK 10 WASHINGTON PARK 10 WASHINGTON PARK 11 WASHINGTON PARK 12 WASHINGTON PARK 13 WASHINGTON PARK 14 WASHINGTON PARK 15 GRAND BOULEVARD 16 GRAND BOULEVARD 17 WASHINGTON PARK 17 GRAND BOULEVARD 18 GRAND BOULEVARD 18 GRAND BOULEVARD 19 FULLER PARK 19 GRAND BOULEVARD 19 FULLER PARK 20 GRAND BOULEVARD 21 GRAND BOULEVARD 21 GRAND BOULEVARD 22 GRAND BOULEVARD 23 GRAND BOULEVARD 24 GRAND BOULEVARD 25 GRAND BOULEVARD 26 GRAND BOULEVARD 27 GRAND BOULEVARD 2 | Partially Verified Partially Verified Unverified Unveri | 1/21/1970 |
| 20-03-123-018-0000 20-03-03-019-0000 20-16-206-054-0000 20-16-206-054-0000 20-04-201-017-0000 20-03-104-006-0000 20-03-407-037-0000 17-34-306-032-0000 17-34-306-033-0000 17-34-306-033-0000 17-34-306-033-0000 17-34-306-033-0000 17-34-306-033-0000 17-34-306-039-0000 20-04-403-005-0000 20-04-403-005-0000 20-04-403-005-0000 20-01-121-005-0000 20-10-121-018-0000 20-10-121-018-0000 20-10-306-007-0000 20-10-306-007-0000 20-10-306-007-0000 20-10-306-007-0000 20-10-306-007-0000 20-10-306-007-0000 20-10-306-007-0000 20-10-306-007-0000 20-10-306-007-0000 20-10-306-007-0000 20-10-306-007-0000 20-10-306-007-0000 20-10-306-007-0000 20-10-306-007-0000 20-10-306-007-0000 20-10-306-007-0000 20-10-306-008-0000 20-10-306-008-0000 20-10-305-008-0000 20-10-305-008-0000 20-10-305-008-0000 20-10-305-008-0000 20-10-305-008-0000 20-10-305-008-0000 20-10-305-008-0000 20-10-316-030-0000 20-10-316-030-0000 20-10-316-030-0000 20-10-316-030-0000 20-03-316-030-0000 20-03-316-030-0000 20-03-314-018-0000 20-03-314-018-0000 20-03-314-018-0000 20-03-314-018-0000 20-03-314-018-0000 20-03-314-018-0000 20-03-314-018-0000 20-03-314-018-0000 20-03-314-018-0000 20-03-314-018-0000 20-03-314-018-0000 20-03-314-018-0000 20-03-314-018-0000 | 4247 S CALUMET AVE 4322 S PRAIRIE AVE 344 W 56TH PL 526 S LAFAYETTE AVE 3940 S WELLS ST 307 E PERSHING RD 4436 S VINCENNES AVE 29 E 36TH PL 3656 S WABASH AVE 3660 S WABASH AVE 3660 S WABASH AVE 10 E 37TH ST 3651 S INDIANA AVE 215 W 43RD ST 4319 S WELLS ST 542 E 44TH PL 4734 S PRINCETON AVE 209 E 50TH ST 5037 S INDIANA AVE 5131 S CALUMET AVE 5131 S WABASH AVE 315 W 48TH PL 5011 S SHIELDS AVE 4810 S WABASH AVE 315 E 49TH ST 5135 WABASH AVE 5168 S MICHIGAN AVE 519 E GARFIELD BLVD 5415 SINDIANA AVE 519 E GARFIELD BLVD 5415 INDIANA AVE 519 F GARFIELD BLVD 5415 S PRAIRIE AVE 5131 S PRAIRIE AVE 5131 S PRAIRIE AVE 5131 S PRAIRIE AVE 5143 S PRAIRIE AVE 5143 S PRAIRIE AVE 5143 S PRAIRIE AVE 5145 S PRAIRIE AVE 5151 S WABASH AVE 5151 S WABASH AVE 5165 S WELLS ST 5021 S WABASH AVE 5165 S WELLS ST 5021 S WABASH AVE 5165 S WELLS ST 5021 S WABASH AVE 5175 PRAIRIE AVE 5175 S PRAIRIE AVE | Owned by City | RM-5 RM-5 RS-3 RS-3 RS-3 RS-3 RM-5 RM-5 RM-5 RM-5 RM-5 RM-5 RM-5 RM-5 | 3 GRAND BOULEVARD 3 GRAND BOULEVARD 3 ENGLEWOOD 3 WASHINGTON PARK 3 FULLER PARK 3 GRAND BOULEVARD 3 GRAND BOULEVARD 3 GRAND BOULEVARD 3 DOUGLAS 3 FULLER PARK 3 GRAND BOULEVARD 3 WASHINGTON PARK 3 WASHINGTON PARK 3 FULLER PARK 3 FULLER PARK 3 FULLER PARK 3 GRAND BOULEVARD 3 WASHINGTON PARK 3 GRAND BOULEVARD 3 FULLER PARK 3 GRAND BOULEVARD | Partially Verified Partially Verified Unverified Unveri | |

| 20-09-219-047-0000 | 238 W 51ST ST | Owned by City - | B1-1 | 3 FULLER PARK | Verified | 1/22/2001 - |
|----------------------------------------------------------------------------------------------------------------------------------------------------------------------------------------------------------------------------------------------------------------------------------------------------------------------------------------------------------------------------------------------------------------------------------------------------------------------------------------------------------------------------------------------------------------------------------------------------------------------------------------------------------------------------------------------------------------------------------------------------------------------------------------------------------------------------------------------------------------------------------------------------------------------------------------------------------------------------------------------------------------------------------------------------------------------------------------------------------------------------------------------------------------------------------------------------------------------------------------------------------------------------------------------------------------------------------------------------------------------------------------------------------------------------------------------------------------------------------------------------------------------------------------------------------------------------------------------------------------------------------------------------------------------------------------------------------------------------------------------------------------------------------------------------------------------------------------------------------------------|--------------------------------------------------------------------------------------------------------------------------------------------------------------------------------------------------------------------------------------------------------------------------------------------------------------------------------------------------------------------------------------------------------------------------------------------------------------------------------------------------------------------------------------------------------------------------------------------------------------------------------------------------------------------------------------------------------------------------------------------------------------------------------------------------------------------------------------------------------------------------------------------------------------------------------------------------------------------------------------------------------------------------------------------------------------------------------------------------------------------------------------------------------------------------------------------------------------------------------------------------------------------------------------------------------------------------------------------------------------------------------------------------------------------------------------------------------------------------------------------------------------------------------------------------------------------------------------------------------------------------------------------------------------------------------------------------------------------------------------------------------------------------------------------------------------------------------------------------------------------------------------------------------------------------------------------------------------------------------------------------------------------------------------------------------------------------------------------------------------------------------|--------------------------------------------------------------------------------------------------------------------------------------------------------------------------------------------------------------------------------------------------------------------------------------------------------------------------------------------------------------------------------------------------------------------------------------------------------------------------------------------------------------------------------------------------------------------------------------------------------------------------------------------------------------------------------------------------------------------------------------------------------------------------------------------------------------------------------------------------------------------------------------------------------------------------------------------------------------------------------------------------------------------------------------------------------------------------------------------------------------------------------------------------------------------------------------------------------------------------------------------------------------------------------------------------------------------------------------------------------------------------------------------------------------------------------------------------------------------------------------------------------------------------------------------------------------------------------------------------------------------------------------------------------------------------------------------------------------------------------------------------------------------------------------------------------------------------------------------------------------------------------------------------------------------------------------------------------------------------------------------------------------------------------------------------------------------------------------------------------------------------------|-------------------------------------------------------------------------------------------------------------------------------------------------|--------------------------------------------------------------------------------------------------------------------------------------------------------------------------------------------------------------------------------------------------------------------------------------------------------------------------------------------------------------------------------------------------------------------------------------------------------------------------------------------------------------------------------------------------------------------------------------------------------------------------------------------------------------------------------------------------------------------------------------------------------------------------------------------------------------------------------------------------------------------------------------------------------------------------------------------------------------------------------------------------------------------------------------------------------------------------------------------------------------------------------------------------------------------------------------------------------------------------------------------------------------------------------------------------------------------------------------------------------------------------------------------------------------------------------------------------------------------------------------------------------------------------------------------------------------------------------------------------------------------------------------------------------------------------------------------------------------------------------------------------------------------------------------------------------------------------------------------------------------------------------------------------------------------------------------------------------------------------------------------------------------------------------------------------------------------------------------------------------------------------------|--------------------------------------------------------------------------------------------------------------------------------------------------------------------------------------------------------------------------------------------------------------------------------------------------------------------------------------------------------------------------------------------------------------------------------------------------------------------------------------------------------------------------------------------------------------------------------------------------------------------------------------------------------------------------------------------------------------------------------------------------------------------------------------------------------------------------------------------------------------------------------------------------------------------------------------------------------------------------------------------------------------------------------------------------------------------------------------------------------------------------------------------------------------------------------------------------------------------------------------------------------------------------------------------------------------------------------------------------------------------------------------------------------------------------------------------------------------------------------------------------------------------------------------------------------------------------------------------------------------------------------------------------------------------------------------------------------------------------------------------------------------------------------------------------------------------------------------------------------------------------------------------------------------------------------------------------------------------------------------------------------------------------------------------------------------------------------------------------------------------------------|------------------------------------------------------------------------------------------------------|
| 20-10-101-001-0000 | 45 E 47TH ST | Owned by City - | | 3 GRAND BOULEVARD | Verified | 8/11/1977 - |
| 20-16-201-073-0000 | 5626 S PRINCETON AVE | Owned by City - | RS-3 | 3 ENGLEWOOD | Unverified - | 4/24/4005 |
| 20-03-305-034-0000 20-03-408-002-0000 | 4348 S DR MARTIN LUTHER KING JR DR 4411 S VINCENNES AVE | Owned by City - | | 3 GRAND BOULEVARD 3 GRAND BOULEVARD | Verified Verified | 1/24/1995 - |
| | | Owned by City - Owned by City - | | | | 8/23/1982 - 2/2/2001 - |
| 20-10-301-042-0000 20-03-422-004-0000 | 5138 S MICHIGAN AVE 417 E 46TH PL | Owned by City - Owned by City - | RM-5 RM-5 | 3 WASHINGTON PARK 3 GRAND BOULEVARD | Verified Verified | 6/18/1985 - |
| 20-03-422-004-0000 | 4466 S PRINCETON AVE | | RS-3 | 3 FULLER PARK | Verified | 11/1/1996 - |
| 20-04-415-032-0000 | 5611 S WENTWORTH AVE | Owned by City - | B3-1 | 3 ENGLEWOOD | Unverified - | 11/1/1990 - |
| | 5649 S WENTWORTH AVE | Owned by City - Owned by City - | | 3 ENGLEWOOD | Unverified - | - |
| 20-16-204-030-0000 20-03-501-013-6002 | 201 E 40TH ST | Owned by City - Owned by City - | B3-1 RM-5 | 3 GRAND BOULEVARD | Verified - | 9/3/1986 - |
| 20-03-301-013-6002 | 4365 S SHIELDS AVE | Owned by City - | RS-3 | 3 FULLER PARK | Unverified - | 9/3/1960 - |
| 20-04-443-031-0000 | 134 W SWANN ST | Owned by City - | RS-3 | 3 FULLER PARK | Unverified - | - |
| 17-34-321-019-0000 | 23 E 38TH ST | Owned by City - | | 3 DOUGLAS | Unverified - | - |
| 20-03-222-018-0000 | 441 E 42ND PL | Owned by City - | RM-5 | 3 GRAND BOULEVARD | Unverified - | - |
| 17-34-306-024-0000 | 33 E 36TH PL | Owned by City - | RM-5 | 3 DOUGLAS | Unverified - | |
| 17-34-306-038-0000 | 3664 S WABASH AVE | Owned by City - | RM-5 | 3 DOUGLAS | Unverified - | |
| 20-03-212-038-0000 | 444 E BOWEN AVE | Owned by City - | | 3 GRAND BOULEVARD | Unverified - | |
| 17-34-309-045-0000 | 3653 S INDIANA AVE | Owned by City - | RM-5 | 3 DOUGLAS | Unverified - | |
| 20-04-403-007-0000 | 4317 S WELLS ST | Owned by City - | RS-3 | 3 FULLER PARK | Unverified - | |
| 20-09-201-039-0000 | 4821 S SHIELDS AVE | Owned by City - | RS-3 | 3 FULLER PARK | Unverified - | |
| 20-09-201-045-0000 | 4726 S PRINCETON AVE | Owned by City - | | 3 FULLER PARK | Unverified - | _ |
| 20-10-123-017-0000 | 5000 S DR MARTIN LUTHER KING JR DR | Owned by City - | B3-3 | 3 GRAND BOULEVARD | Unverified - | _ |
| 20-10-123-021-0000 | 5026 S DR MARTIN LUTHER KING JR DR | Owned by City - | RS-1 | 3 GRAND BOULEVARD | Unverified - | _ |
| 20-10-201-012-0000 | 4732 S FORRESTVILLE AVE | Owned by City - | RM-5 | 3 GRAND BOULEVARD | Unverified - | _ |
| 20-10-116-002-0000 | 4905 S PRAIRIE AVE | Owned by City - | RM-5 | 3 GRAND BOULEVARD | Unverified - | _ |
| 20-10-116-023-0000 | 4932 S CALUMET AVE | Owned by City - | | 3 GRAND BOULEVARD | Unverified - | _ |
| 20-10-121-009-0000 | 217 E 50TH ST | Owned by City - | RM-5 | 3 GRAND BOULEVARD | Unverified - | _ |
| 20-10-104-014-0000 | 310 E 48TH ST | Owned by City - | RM-5 | 3 GRAND BOULEVARD | Unverified - | _ |
| 20-09-303-008-0000 | 5115 S LOWE AVE | Owned by City - | | 3 NEW CITY | Unverified - | _ |
| 20-10-305-058-0000 | 5216 S CALUMET AVE | Owned by City - | | 3 WASHINGTON PARK | Unverified - | _ |
| 20-10-306-017-0000 | 5159 S CALUMET AVE | Owned by City - | RM-5 | 3 WASHINGTON PARK | Unverified - | _ |
| 20-10-105-003-0000 | 4755 S CALUMET AVE | Owned by City - | B3-3 | 3 GRAND BOULEVARD | Unverified - | |
| 20-09-408-017-0000 | 5206 S PRINCETON AVE | Owned by City - | | 3 FULLER PARK | Unverified - | |
| 20-09-410-037-0000 | 5236 S WELLS ST | Owned by City - | | 3 FULLER PARK | Unverified - | |
| 20-09-416-020-0000 | 5363 S SHIELDS AVE | Owned by City - | RS-3 | 3 FULLER PARK | Unverified - | - |
| 20-10-309-021-0000 | 5403 S WABASH AVE | | RT-4 | 3 WASHINGTON PARK | Unverified - | - |
| 20-10-303-021-0000 | | Owned by City - | RT-4 | 3 GRAND BOULEVARD | | - |
| | 4909 S WABASH AVE | Owned by City - Owned by City - | | 3 FULLER PARK | Unverified - | - |
| 20-09-218-002-0000 | 5001 S SHIELDS AVE | | | 3 FULLER PARK | Unverified - | - |
| 20-09-218-040-0000 | 322 W 51ST ST | Owned by City - | RS-3 | | Unverified - | - |
| 20-10-111-010-0000 | 4845 S CALUMET AVE | Owned by City - | RM-5 | 3 GRAND BOULEVARD | Unverified - | - |
| 20-09-310-023-0000 | 5257 S UNION AVE | Owned by City - | RS-3 | 3 NEW CITY | Unverified - | - |
| 20-09-219-008-0000 | 5021 S PRINCETON AVE | Owned by City - | | 3 FULLER PARK | Unverified - | - |
| 20-10-312-008-0000 | 5325 S PRAIRIE AVE | Owned by City - | RM-5 | 3 WASHINGTON PARK | Unverified - | - |
| 20-10-302-002-0000 | 5113 S MICHIGAN AVE | Owned by City - | B3-3 | 3 WASHINGTON PARK | Unverified - | - |
| 20-10-313-013-0000 | 5316 S DR MARTIN LUTHER KING JR DR | Owned by City - | RM-5 | 3 WASHINGTON PARK | Unverified - | - |
| 20-10-303-013-0000 | 5220 S INDIANA AVE | Owned by City - | | 3 WASHINGTON PARK | Unverified - | - |
| 20-10-102-006-0000 | 4731 S MICHIGAN AVE | Owned by City - | | 3 GRAND BOULEVARD | Unverified - | - |
| 20-10-304-028-0000 | 5227 S INDIANA AVE | Owned by City - | - RM-5 | 3 WASHINGTON PARK | | |
| | | | | | Unverified - | 40/0/4000 |
| 20-03-421-020-0000 | 434 E 46TH PL | Owned by City - | RM-5 | 3 GRAND BOULEVARD | Partially Verified | 12/2/1996 - |
| 20-03-316-019-0000 | 4516 S CALUMET AVE | Owned by City - | RM-5 RM-5 | 3 GRAND BOULEVARD 3 GRAND BOULEVARD | Partially Verified Unverified - | 12/2/1996 - |
| 20-03-316-019-0000 20-03-121-025-0000 | 4516 S CALUMET AVE 4218 S PRAIRIE AVE | Owned by City - Owned by City - | RM-5 RM-5 RM-5 | 3 GRAND BOULEVARD 3 GRAND BOULEVARD 3 GRAND BOULEVARD | Partially Verified Unverified - Unverified - | 12/2/1996 - - - |
| 20-03-316-019-0000 20-03-121-025-0000 20-03-323-010-0000 | 4516 S CALUMET AVE 4218 S PRAIRIE AVE 4643 S CALUMET AVE | Owned by City - Owned by City - Owned by City - | RM-5 RM-5 RM-5 RM-5 | 3 GRAND BOULEVARD 3 GRAND BOULEVARD 3 GRAND BOULEVARD 3 GRAND BOULEVARD | Partially Verified Unverified - Unverified - Unverified - | - - - |
| 20-03-316-019-0000 20-03-121-025-0000 20-03-323-010-0000 20-04-206-040-0000 | 4516 S CALUMET AVE 4218 S PRAIRIE AVE 4643 S CALUMET AVE 3935 S DEARBORN ST | Owned by City - Owned by City - Owned by City - Owned by City - | RM-5 RM-5 RM-5 RM-5 PD 1143 | 3 GRAND BOULEVARD 3 GRAND BOULEVARD 3 GRAND BOULEVARD 3 GRAND BOULEVARD 3 GRAND BOULEVARD | Partially Verified Unverified - Unverified - Unverified - Verified | 12/2/1996 - - - - - - 4/2/2004 - |
| 20-03-316-019-0000 20-03-121-025-0000 20-03-323-010-0000 20-04-206-040-0000 20-04-222-018-0000 | 4516 S CALUMET AVE 4218 S PRAIRIE AVE 4643 S CALUMET AVE 3935 S DEARBORN ST 4215 S PRINCETON AVE | Owned by City - | RM-5 RM-5 RM-5 RM-5 RM-5 PD 1143 | 3 GRAND BOULEVARD 3 FULLER PARK | Partially Verified Unverified - Unverified - Unverified - Verified - Unverified - | - - - |
| 20-03-316-019-0000 20-03-121-025-0000 20-03-323-010-0000 20-04-206-040-0000 20-04-222-018-0000 20-03-122-036-0000 | 4516 S CALUMET AVE 4218 S PRAIRIE AVE 4643 S CALUMET AVE 3935 S DEARBORN ST 4215 S PRINCETON AVE 4228 S CALUMET AVE | Owned by City | RM-5 RM-5 RM-5 RM-5 PD 1143 RS-3 RM-5 | 3 GRAND BOULEVARD 3 FULLER PARK 3 GRAND BOULEVARD | Partially Verified Unverified - Unverified - Verified - Unverified - Unverified - Unverified - | - - - |
| 20-03-316-019-0000 20-03-121-025-0000 20-03-323-010-0000 20-04-206-040-0000 20-04-222-018-0000 20-03-122-036-0000 20-03-308-011-0000 | 4516 S CALUMET AVE 4218 5 PRAIRIE AVE 4643 5 CALUMET AVE 3935 S DEARBORN ST 4215 5 PRINCETON AVE 4228 5 CALUMET AVE 4441 S MICHIGAN AVE | Owned by City - | RM-5 RM-5 RM-5 RM-5 PD 1143 RS-3 RM-5 RM-5 | 3 GRAND BOULEVARD 3 FULLER PARK 3 GRAND BOULEVARD 3 GRAND BOULEVARD 3 GRAND BOULEVARD | Partially Verified Unverified - Unverified - Verified - Verified - Unverified - Unverified - Unverified - Unverified - | - - - |
| 20-03-316-019-0000 20-03-121-025-0000 20-03-323-010-0000 20-04-226-040-0000 20-04-222-018-0000 20-03-122-036-0000 20-03-308-011-0000 20-03-313-009-0000 | 4516 S CALUMET AVE 4218 5 PRAIRIE AVE 4643 S CALUMET AVE 3935 S DEARBORN ST 4215 5 PRINCETON AVE 4228 S CALUMET AVE 4441 S MICHIGAN AVE 4525 S WABASH AVE | Owned by City - | RM-5 RM-5 RM-5 RM-5 PD 1143 RS-3 RM-5 RM-5 | 3 GRAND BOULEVARD 5 FULLER PARK 3 GRAND BOULEVARD 3 GRAND BOULEVARD 3 GRAND BOULEVARD 3 GRAND BOULEVARD | Partially Verified Unverified - Unverified - Unverified - Verified Unverified - | - - - |
| 20-03-316-019-0000 20-03-121-025-0000 20-03-323-010-0000 20-04-206-040-0000 20-03-122-036-0000 20-03-308-011-0000 20-03-313-009-0000 20-03-418-008-0000 | 4516 S CALUMET AVE 4218 S PRAIRIE AVE 4643 S CALUMET AVE 3935 S DEARBORN ST 4215 S PRINCETON AVE 4228 S CALUMET AVE 4441 S MICHIGAN AVE 4525 S WABASH AVE 621 E 45TH ST | Owned by City | RM-5 RM-5 RM-5 RM-5 PD 1143 RS-3 RM-5 RM-5 RT-4 | 3 GRAND BOULEVARD | Partially Verified Unverified - Unverified - Unverified - Verified - Unverified - | - - - |
| 20-03-316-019-0000 20-03-121-025-0000 20-03-323-010-0000 20-04-206-040-0000 20-04-222-018-0000 20-03-308-011-0000 20-03-313-009-0000 20-03-418-008-0000 20-03-418-008-0000 20-03-422-018-0000 | 4516 S CALUMET AVE 4218 5 PRAIRIE AVE 4643 5 CALUMET AVE 3935 S DEARBORN ST 4215 5 PRINCETON AVE 4228 5 CALUMET AVE 4441 S MICHIGAN AVE 4525 S WABASH AVE 621E 4 STH ST 424 E 47TH ST | Owned by City | RM-5 RM-5 RM-5 PD 1143 RS-3 RM-5 RM-5 RM-5 RT-4 RT-4 | 3 GRAND BOULEVARD 3 FULLER PARK 3 GRAND BOULEVARD | Partially Verified Unverified - Unverified - Unverified - Verified - Unverified - | - - - |
| 20-03-316-019-0000 20-03-121-025-0000 20-03-123-010-0000 20-04-206-040-0000 20-04-222-018-0000 20-03-3122-036-0000 20-03-313-009-0000 20-03-418-008-0000 20-03-418-008-0000 20-03-418-008-0000 20-03-116-013-0000 | 4516 S CALUMET AVE 4218 5 PRAIRIE AVE 4643 S CALUMET AVE 3935 S DEARBORN ST 4215 5 PRINCETON AVE 4228 S CALUMET AVE 4441 S MICHIGAN AVE 4525 S WABASH AVE 621 E 45TH ST 4108 S CALUMET AVE | Owned by City | RM-5 RM-5 RM-5 PD 1143 RS-3 RM-5 RM-5 RT-4 RT-4 B3-3 RM-5 | 3 GRAND BOULEVARD | Partially Verified Unverified - Unverified - Unverified - Verified Unverified - Unverified | - - - |
| 20-03-316-019-0000 20-03-121-025-0000 20-03-123-010-0000 20-04-206-040-0000 20-04-222-018-0000 20-03-308-011-0000 20-03-318-009-0000 20-03-418-008-0000 20-03-418-008-0000 20-03-116-013-0000 20-03-118-034-0000 | 4516 S CALUMET AVE 4218 S PRAIRIE AVE 4643 S CALUMET AVE 3935 S DEARBORN ST 4215 S PRINCETON AVE 4228 S CALUMET AVE 4441 S MICHIGAN AVE 4525 S WABASH AVE 621 E 45TH ST 424 E 47TH ST 4108 S CALUMET AVE 4250 S WABASH AVE | Owned by City | RM-5 RM-5 RM-5 RM-5 RM-5 PD 1143 RS-3 RM-5 RM-5 RM-5 RM-5 RT-4 RT-4 RT-4 RT-4 RT-4 RT-4 | 3 GRAND BOULEVARD | Partially Verified Unverified - Unverified - Unverified - Verified - Unverified - | 4/2/2004 - - - - - - - - - - |
| 20-03-316-019-0000 20-03-121-025-0000 20-03-323-010-0000 20-04-206-040-0000 20-04-222-018-0000 20-03-308-011-0000 20-03-313-009-0000 20-03-313-009-0000 20-03-318-008-0000 20-03-416-018-0000 20-03-116-013-0000 20-03-116-013-0000 20-03-400-016-0000 | 4516 S CALUMET AVE 4218 5 PRAIRIE AVE 4643 5 CALUMET AVE 3935 S DEARBORN ST 4215 5 PRINCETON AVE 4228 5 CALUMET AVE 4441 S MICHIGAN AVE 4525 S WABASH AVE 621 E 45TH ST 424 E 47TH ST 4108 5 CALUMET AVE 4250 S WABASH AVE 5108 5 PRINCETON AVE | Owned by City | RM-5 RM-5 RM-5 PD 1143 RS-3 RM-5 RM-5 RT-4 RT-4 B3-3 RM-5 RM-5 RM-5 | 3 GRAND BOULEVARD 3 FULLER PARK | Partially Verified Unverified - Unverified - Unverified - Verified - Unverified - Partially Verified | 4/2/2004 - - - - - - - - - - - - - - - - - - - |
| 20-03-316-019-0000 20-03-121-025-0000 20-03-123-010-0000 20-04-220-018-0000 20-03-122-036-0000 20-03-313-009-0000 20-03-313-009-0000 20-03-418-008-0000 20-03-116-013-0000 20-03-116-013-0000 20-03-116-013-0000 20-03-118-034-0000 20-03-118-034-0000 20-03-419-018-0000 | 4516 S CALUMET AVE 4218 5 PRAIRIE AVE 4643 S CALUMET AVE 3935 S DEARBORN ST 4215 5 PRINCETON AVE 4228 S CALUMET AVE 4441 5 MICHIGAN AVE 4525 S WABASH AVE 621 E 45TH ST 4108 S CALUMET AVE 4250 S WABASH AVE 5108 5 PRINCETON AVE 5310 S LA SALLE ST | Owned by City | RM-5 RM-5 RM-5 PD 1143 RS-3 RM-5 RM-5 RT-4 B3-3 RM-5 RT-4 RT-4 B3-3 RM-5 RM-5 | 3 GRAND BOULEVARD 3 FOLLER PARK 3 FULLER PARK | Partially Verified Unverified - Unverified - Unverified - Verified - Unverified - Partially Verified Partially Verified | 4/2/2004 |
| 20-03-316-019-0000 20-03-121-025-0000 20-03-123-010-0000 20-04-206-040-0000 20-04-226-018-0000 20-03-308-011-0000 20-03-318-009-0000 20-03-418-008-0000 20-03-418-008-0000 20-03-116-013-0000 20-03-118-034-0000 20-03-118-034-0000 20-03-118-034-0000 20-03-419-018-0000 20-03-419-018-0000 | 4516 S CALUMET AVE 4218 S PRAIRIE AVE 4643 S CALUMET AVE 3935 S DEARBORN ST 4215 S PRINCETON AVE 4228 S CALUMET AVE 4441 S MICHIGAN AVE 4525 S WABASH AVE 621 E 45TH ST 424 E 47TH ST 4108 S CALUMET AVE 4250 S WABASH AVE 5108 S PRINCETON AVE 5310 S LA SALLE ST 424 E 45TH PL | Owned by City | RM-5 RM-5 RM-5 RM-5 RM-5 RM-5 RM-5 RM-5 | 3 GRAND BOULEVARD 3 FULLER PARK 3 GRAND BOULEVARD | Partially Verified Unverified - Unverified - Unverified - Verified - Unverified - Verified - Partially Verified Verified Verified | 4/2/2004 |
| 20-03-316-019-0000 20-03-121-025-0000 20-03-323-010-0000 20-04-206-040-0000 20-04-222-018-0000 20-03-308-011-0000 20-03-313-009-0000 20-03-313-009-0000 20-03-318-008-0000 20-03-422-018-0000 20-03-116-013-0000 20-03-109-1018-0000 20-09-419-018-0000 20-09-419-018-0000 20-09-202-027-0000 | 4516 S CALUMET AVE 4218 5 PRAIRIE AVE 4643 5 CALUMET AVE 3935 S DEARBORN ST 4215 5 PRINCETON AVE 4228 5 CALUMET AVE 4441 S MICHIGAN AVE 4525 S WABASH AVE 621 E 45TH ST 424 E 47TH ST 4108 5 CALUMET AVE 4250 S WABASH AVE 5108 S PRINCETON AVE 5310 S LA SALLE ST 424 E 46TH PL 4755 S PRINCETON AVE | Owned by City | RM-5 RM-5 RM-5 RM-5 PD 1143 RS-3 RM-5 RM-5 RT-4 RT-4 B3-3 RM-5 RM-5 RM-5 RM-5 RM-5 RM-5 RM-5 | 3 GRAND BOULEVARD 3 FULLER PARK 3 FULLER PARK 3 GRAND BOULEVARD 3 FULLER PARK 3 FULLER PARK 3 GRAND BOULEVARD 3 FRAND BOULEVARD | Partially Verified Unverified - Unverified - Unverified - Verified Unverified - Verified - Partially Verified Verified Verified Verified | 4/2/2004 |
| 20-03-316-019-0000 20-03-121-025-0000 20-03-123-010-0000 20-04-206-040-0000 20-04-222-018-0000 20-03-313-009-0000 20-03-313-009-0000 20-03-318-010-0000 20-03-116-013-0000 20-03-116-013-0000 20-03-118-034-0000 20-03-118-034-0000 20-03-116-013-0000 20-03-116-013-0000 20-03-116-013-0000 20-03-116-013-0000 20-03-116-013-0000 20-03-116-013-0000 20-03-116-013-0000 20-03-116-013-0000 20-03-116-013-0000 20-03-116-013-0000 20-03-03-03-03-03-03-03-03-03-03-03-03-03 | 4516 S CALUMET AVE 4218 5 PRAIRIE AVE 4643 S CALUMET AVE 3935 S DEARBORN ST 4215 5 PRINCETON AVE 4228 S CALUMET AVE 4441 S MICHIGAN AVE 4452 S WABASH AVE 621E 4 STH ST 4108 S CALUMET AVE 4250 S WABASH AVE 5108 5 PRINCETON AVE 5310 S LA SALLE ST 424 E 45TH B I 4755 S PRINCETON AVE 5310 S LA SALLE ST 426 E 45TH P I 4755 S PRINCETON AVE 5647 S WENTWORTH AVE | Owned by City | RM-5 RM-5 RM-5 PD 1143 RS-3 RM-5 RM-5 RT-4 RT-4 B3-3 RM-5 RM-5 RM-5 RM-5 RM-5 RM-5 RM-5 | 3 GRAND BOULEVARD 3 FOAND BOULEVARD 3 FOAND BOULEVARD 3 FULLER PARK 3 FULLER PARK 3 FULLER PARK 3 FULLER PARK 3 FOAND BOULEVARD | Partially Verified Unverified - Verified - | 4/2/2004 |
| 20-03-316-019-0000 20-03-121-025-0000 20-03-123-010-0000 20-04-206-040-0000 20-04-222-018-0000 20-03-308-011-0000 20-03-318-009-0000 20-03-318-008-0000 20-03-418-008-0000 20-03-418-008-0000 20-03-418-018-0000 20-03-418-018-0000 20-03-418-018-0000 20-03-419-018-0000 20-03-421-016-0000 20-03-421-016-0000 20-03-210-0000 20-03-210-0000 20-03-210-0000 20-03-210-0000 20-16-204-029-0000 20-16-205-033-0000 | 4516 S CALUMET AVE 4218 S PRAIRIE AVE 4438 S CALUMET AVE 3935 S DEARBORN ST 4215 S PRINCETON AVE 4228 S CALUMET AVE 4441 S MICHIGAN AVE 4525 S WABASH AVE 621 E 45TH ST 424 E 47TH ST 4108 S CALUMET AVE 4250 S WABASH AVE 5108 S PRINCETON AVE 5310 S LA SALLE ST 424 E 45TH DI 4755 S PRINCETON AVE 547 S WENTWORTH AVE 547 S WENTWORTH AVE 5548 S PERRY AVE | Owned by City | RM-5 RM-5 RM-5 RM-5 RM-5 RM-5 RM-5 RM-5 | 3 GRAND BOULEVARD 3 FULLER PARK 3 FULLER PARK 3 GRAND BOULEVARD 3 FULLER PARK | Partially Verified Unverified - Verified - Unverified - | 4/2/2004 |
| 20-03-316-019-0000 20-03-121-025-0000 20-03-323-010-0000 20-04-206-040-0000 20-04-222-018-0000 20-03-308-011-0000 20-03-313-009-0000 20-03-313-009-0000 20-03-318-008-0000 20-03-422-018-0000 20-03-418-018-0000 20-03-116-013-0000 20-03-116-013-0000 20-03-116-013-0000 20-03-116-013-0000 20-03-116-013-0000 20-03-116-013-0000 20-03-116-013-0000 20-03-116-013-0000 20-03-212-016-0000 20-03-212-016-0000 20-16-204-029-0000 20-16-206-033-0000 20-16-206-055-0000 | 4516 S CALUMET AVE 4218 5 PRAIRIE AVE 4643 5 CALUMET AVE 3935 S DEARBORN ST 4215 5 PRINCETON AVE 4228 5 CALUMET AVE 4441 S MICHIGAN AVE 44525 S WABASH AVE 621 E 45TH ST 424 E 47TH ST 4108 5 CALUMET AVE 4250 S WABASH AVE 5108 S PRINCETON AVE 5310 S LA SALLE ST 424 E 46TH PL 4755 S PRINCETON AVE 5310 S LA SALLE ST 542 E 46TH PL 4755 S PRINCETON AVE 5647 S WENTWORTH AVE 5548 S PERRY AVE 5528 S LAFAYETTE AVE | Owned by City | RM-5 RM-5 RM-5 RM-5 RM-5 RM-5 RM-5 RM-5 | 3 GRAND BOULEVARD 4 GRAND BOULEVARD 5 GRAND BOULEVARD 5 FULLER PARK 5 FULLER PARK 5 GRAND BOULEVARD 5 FULLER PARK 6 GRAND BOULEVARD 7 GRAN | Partially Verified Unverified - Unverified - Verified - Unverified - Verified - Partially Verified Verified - Verified - Verified - Unverified - | 4/2/2004 |
| 20-03-316-019-0000 20-03-121-025-0000 20-03-123-010-0000 20-04-226-040-0000 20-04-226-018-0000 20-03-308-011-0000 20-03-308-011-0000 20-03-318-009-0000 20-03-418-008-0000 20-03-418-008-0000 20-03-118-034-0000 20-03-118-034-0000 20-03-118-034-0000 20-03-121-016-0000 20-03-121-016-0000 20-03-021-027-0000 20-16-205-033-0000 20-16-205-033-0000 20-16-206-055-0000 20-16-206-055-0000 | 4516 S CALUMET AVE 4218 S PRAIRIE AVE 4218 S PRAIRIE AVE 4043 S CALUMET AVE 3935 S DEARBORN ST 4215 S PRINCETON AVE 4228 S CALUMET AVE 4441 S MICHIGAN AVE 4525 S WABASH AVE 621 E 45TH ST 424 E 47TH ST 4108 S CALUMET AVE 4250 S WABASH AVE 5108 S PRINCETON AVE 5310 S LA SALLE ST 424 E 46TH PL 4755 S PRINCETON AVE 5548 S PERRY AVE 5548 S PERRY AVE 5548 S LAFAYETTE AVE | Owned by City | RM-5 RM-5 RM-5 RM-5 RM-5 RM-5 RM-5 RM-5 | 3 GRAND BOULEVARD 3 FORND BOULEVARD 3 FORND BOULEVARD 3 FULLER PARK 3 FULLER PARK 3 FULLER PARK 3 FULLER PARK 3 ENGLEWOOD 3 WASHINGTON PARK 3 WASHINGTON PARK | Partially Verified Unverified - Verified - Verified - Verified - Verified - Verified - Verified - Unverified - | 4/2/2004 |
| 20-03-316-019-0000 20-03-121-025-0000 20-03-121-025-0000 20-04-206-040-0000 20-04-222-018-0000 20-03-122-036-0000 20-03-308-011-0000 20-03-318-008-0000 20-03-418-008-0000 20-03-418-008-0000 20-03-418-018-0000 20-09-400-016-0000 20-09-400-016-0000 20-09-202-027-0000 20-16-206-055-0000 20-16-206-055-0000 20-16-206-055-0000 20-16-206-050-0000 | 4516 S CALUMET AVE 4218 S PRAIRIE AVE 4218 S PRAIRIE AVE 4393 S DEARBORN ST 4215 S PRINCETON AVE 4228 S CALUMET AVE 4241 S MICHIGAN AVE 4525 S WABASH AVE 621 E 45TH ST 424 E 47TH ST 4108 S CALUMET AVE 4250 S WABASH AVE 5108 S PRINCETON AVE 5310 S LA SALLE ST 424 E 45TH DI 4755 S PRINCETON AVE 5528 S PRINCETON AVE 5528 S PRINCETON AVE 5545 S LEFANYMORTH AVE 5548 S LEFANYETTE AVE 5546 S LAFANYETTE AVE 5565 S LAFANYETTE AVE | Owned by City | RM-5 RM-5 RM-5 RM-5 RM-5 RM-5 RM-5 RM-5 | 3 GRAND BOULEVARD 3 FULLER PARK 4 FULLER PARK 5 FULLER PARK 7 FULLER PARK 7 FULLER PARK 8 ENGLEWOOD 7 WASHINGTON PARK 8 WASHINGTON PARK 9 WASHINGTON PARK 8 WASHINGTON PARK | Partially Verified Unverified - Verified - Verified - Verified - Verified - Unverified - | 4/2/2004 |
| 20-03-316-019-0000 20-03-121-025-0000 20-03-323-010-0000 20-04-206-040-0000 20-04-222-018-0000 20-03-308-011-0000 20-03-313-009-0000 20-03-313-009-0000 20-03-313-009-0000 20-03-418-008-0000 20-03-422-018-0000 20-03-116-013-0000 20-03-116-013-0000 20-03-116-013-0000 20-03-116-013-0000 20-03-116-013-0000 20-03-116-013-0000 20-03-116-013-0000 20-03-121-016-0000 20-03-212-016-0000 20-16-204-029-0000 20-16-206-055-0000 20-16-206-062-0000 20-16-207-034-0000 20-16-207-034-0000 | 4516 S CALUMET AVE 4218 5 PRAIRIE AVE 4643 5 CALUMET AVE 3935 S DEARBORN ST 4215 5 PRINCETON AVE 4228 5 CALUMET AVE 4441 S MICHIGAN AVE 4428 S CALUMET AVE 4441 S MICHIGAN AVE 4525 S WABASH AVE 621 E 45TH ST 424 E 47TH ST 4108 5 CALUMET AVE 4250 S WABASH AVE 5108 S PRINCETON AVE 5310 S LA SALLE ST 424 E 46TH PL 4755 S PRINCETON AVE 5340 S LA SALLE ST 5454 S PERRY AVE 5548 S PERRY AVE 5548 S LAFAYETTE AVE 5561 S LAFAYETTE AVE 5661 S LAFAYETTE AVE 5661 S LAFAYETTE AVE | Owned by City | RM-5 RM-5 RM-5 RM-5 PD 1143 RS-3 RM-5 RM-5 RM-5 RM-5 RM-5 RM-5 RM-4 RT-4 B3-3 RM-5 RM-5 RM-5 RM-5 RM-5 RM-5 RM-5 RM-5 | 3 GRAND BOULEVARD 4 GRAND BOULEVARD 5 GRAND BOULEVARD 5 GRAND BOULEVARD 7 FULLER PARK 7 FULLER PARK 7 FULLER PARK 7 FULLER PARK 8 ENGLEWOOD 7 WASHINGTON PARK 8 WASHINGTON PARK | Partially Verified Unverified - Unverified - Unverified - Verified Unverified - | 4/2/2004 |
| 20-03-316-019-0000 20-03-121-025-0000 20-03-123-010-0000 20-04-206-040-0000 20-04-226-018-0000 20-03-122-036-0000 20-03-308-011-0000 20-03-318-009-0000 20-03-418-008-0000 20-03-418-038-0000 20-03-118-034-0000 20-03-118-034-0000 20-03-118-034-0000 20-03-118-034-0000 20-03-108-034-034-034-034-034-034-034-034-034-034 | 4516 S CALUMET AVE 4218 S PRAIRIE AVE 4218 S PRAIRIE AVE 3935 S DEARBORN ST 4215 S PRINCETON AVE 4228 S CALUMET AVE 4241 S MICHIGAN AVE 4521 S WABASH AVE 6521 E 45TH ST 424 E 47TH ST 4210 S CALUMET AVE 4250 S WABASH AVE 5108 S PRINCETON AVE 5310 S LA SALLE ST 424 E 46TH PL 4755 S PRINCETON AVE 5547 S WENTWORTH AVE 5548 S PERRY AVE 5528 S LAFAYETTE AVE 5631 S LAFAYETTE AVE 5631 S LAFAYETTE AVE 5647 S LAFAYETTE AVE 5647 S LAFAYETTE AVE 5647 S LAFAYETTE AVE | Owned by City | RM-5 RM-5 RM-5 RM-5 RM-5 RM-5 RM-5 RM-5 | 3 GRAND BOULEVARD 4 GRAND BOULEVARD 5 GRAND BOULEVARD 5 GRAND BOULEVARD 5 GRAND BOULEVARD 6 GRAND BOULEVARD 7 GRAND BOUL | Partially Verified Unverified - Verified - Partially Verified - Verified - Verified - Unverified - | 4/2/2004 |
| 20-03-316-019-0000 20-03-121-025-0000 20-03-123-010-0000 20-04-206-040-0000 20-04-222-018-0000 20-03-122-036-0000 20-03-308-011-0000 20-03-318-008-0000 20-03-418-008-0000 20-03-418-008-0000 20-03-418-018-0000 20-09-419-018-0000 20-09-419-018-0000 20-09-419-018-0000 20-09-202-027-0000 20-16-205-033-0000 20-16-206-055-0000 20-16-206-038-0000 20-16-207-038-0000 20-16-207-038-0000 20-16-207-038-0000 20-16-207-038-0000 20-16-207-038-0000 20-16-207-038-0000 20-16-207-038-0000 20-16-207-038-0000 20-16-207-038-0000 20-16-207-038-0000 20-16-207-038-0000 20-16-207-038-0000 20-16-207-038-0000 20-16-207-038-0000 20-16-207-038-0000 20-16-207-038-0000 20-16-207-038-0000 20-16-207-038-0000 20-16-207-038-0000 | 4516 S CALUMET AVE 4218 5 PRAIRIE AVE 4431 S CALUMET AVE 3935 S DEARBORN ST 4215 5 PRINCETON AVE 4228 S CALUMET AVE 4241 S MICHIGAN AVE 4441 S MICHIGAN AVE 4525 S WABASH AVE 621 E 45TH ST 424 E 47TH ST 4108 S CALUMET AVE 4250 S WABASH AVE 5108 S PRINCETON AVE 5310 S LA SALLE ST 424 E 45TH PL 4755 S PRINCETON AVE 5545 S PRINCETON AVE 5545 S PRINCETON AVE 5548 S PERRY AVE 5548 S LAFAYETTE AVE 5546 S LAFAYETTE AVE 5647 S LAFAYETTE AVE | Owned by City | RM-5 RM-5 RM-5 RM-5 RM-5 RM-5 RM-5 RM-5 | 3 GRAND BOULEVARD 3 FULLER PARK 3 WASHINGTON PARK | Partially Verified Unverified - Verified - Verified - Unverified - | 4/2/2004 |
| 20-03-316-019-0000 20-03-121-025-0000 20-03-323-010-0000 20-04-206-040-0000 20-04-222-018-0000 20-03-308-011-0000 20-03-313-009-0000 20-03-313-009-0000 20-03-313-009-0000 20-03-418-008-0000 20-03-418-018-0000 20-03-419-018-0000 20-03-419-018-0000 20-03-03-018-008-0000 20-03-03-018-008-0000 20-03-03-03-03-03-03-03-03-03-03-03-03-03 | 4516 S CALUMET AVE 4218 5 PRAIRIE AVE 4643 5 CALUMET AVE 3935 S DEARBORN ST 4215 5 PRINCETON AVE 4228 5 CALUMET AVE 4441 S MICHIGAN AVE 4428 S CALUMET AVE 4441 S MICHIGAN AVE 4525 S WABASH AVE 621 E 45TH ST 424 E 47TH ST 4108 5 CALUMET AVE 4250 S WABASH AVE 5108 S PRINCETON AVE 5310 S LA SALLE ST 424 E 46TH PL 4755 S PRINCETON AVE 5340 S LA SALLE ST 5465 S PRINCETON AVE 5547 S WENTWORTH AVE 5548 S PERRY AVE 5548 S PERRY AVE 5548 S LAFAYETTE AVE 5561 S LAFAYETTE AVE 5667 S LAFAYETTE AVE | Owned by City | RM-5 RM-5 RM-5 RM-5 PD 1143 RS-3 RM-5 RM-5 RM-5 RM-5 RT-4 RT-4 B3-3 RM-5 RM-5 RM-5 RM-5 RM-5 RM-5 RM-5 RM-5 | 3 GRAND BOULEVARD 4 GRAND BOULEVARD 5 GRAND BOULEVARD 5 GRAND BOULEVARD 6 GRAND BOULEVARD 7 GRAND BOULEVARD 7 GRAND BOULEVARD 7 FULLER PARK 7 FULLER PARK 7 FULLER PARK 8 FULLER PARK 9 FULLER PARK 9 FULLER PARK 1 FULLER PARK 1 WASHINGTON PARK 1 WASHINGTON PARK 1 WASHINGTON PARK 2 WASHINGTON PARK 3 WASHINGTON PARK 3 WASHINGTON PARK 4 WASHINGTON PARK 5 WASHINGTON PARK 6 WASHINGTON PARK 7 WASHINGTON PARK 8 WASHINGTON PARK 9 WASHINGTON PARK 9 WASHINGTON PARK 9 WASHINGTON PARK 1 WASHINGTON PARK 1 WASHINGTON PARK 1 WASHINGTON PARK 1 WASHINGTON PARK 2 WASHINGTON PARK 3 WASHINGTON PARK 3 WASHINGTON PARK 3 WASHINGTON PARK 4 WASHINGTON PARK 5 WASHINGTON PARK 6 WASHINGTON PARK 7 WASHINGTON PARK 8 WASHINGTON PARK 8 WASHINGTON PARK 9 WASHINGTON PARK | Partially Verified Unverified - Unverified - Unverified - Verified Unverified - Verified - Verified Verified Verified - Unverified - | 4/2/2004 |
| 20-03-316-019-0000 20-03-121-025-0000 20-04-206-040-0000 20-04-206-040-0000 20-04-226-018-0000 20-03-308-011-0000 20-03-318-009-0000 20-03-318-008-0000 20-03-422-018-0000 20-03-422-018-0000 20-03-418-038-0000 20-03-418-038-0000 20-03-118-034-0000 20-03-118-034-0000 20-03-118-034-0000 20-03-421-016-0000 20-09-419-018-0000 20-03-421-016-0000 20-03-421-016-0000 20-16-205-033-0000 20-16-205-033-0000 20-16-207-038-0000 20-16-207-038-0000 20-16-207-038-0000 20-16-207-038-0000 20-16-207-038-0000 20-16-207-038-0000 20-16-207-038-0000 20-16-207-038-0000 20-16-207-038-0000 20-10-207-038-0000 20-10-207-038-0000 20-03-407-023-0000 20-03-407-023-0000 | 4516 S CALUMET AVE 4218 S PRAIRIE AVE 4218 S PRAIRIE AVE 3935 S DEARBORN ST 4215 S PRINCETON AVE 4228 S CALUMET AVE 4241 S MICHIGAN AVE 4525 S WABASH AVE 621 E 45TH ST 424 E 47TH ST 420 S CALUMET AVE 4250 S WABASH AVE 5108 S PRINCETON AVE 5108 S PRINCETON AVE 5310 S LA SALLE ST 424 E 46TH PL 4755 S PRINCETON AVE 5547 S WENTWORTH AVE 5548 S PERRY AVE 5548 S LAFAVETTE AVE 5631 S LAFAVETTE AVE 5631 S LAFAVETTE AVE 5631 S LAFAVETTE AVE 5637 S LAFAVETTE AVE 5638 S LAFAVETTE AVE 5638 S LAFAVETTE AVE 5638 S LAFAVETTE AVE 5631 S LAFAVETTE AVE 5631 S LAFAVETTE AVE 5631 S LAFAVETTE AVE 5631 S LAFAVETTE AVE 5632 S VERNON AVE | Owned by City | RM-5 RM-5 RM-5 RM-5 RM-5 RM-5 RM-5 RM-5 | 3 GRAND BOULEVARD 4 GRAND BOULEVARD 5 GRAND BOULEVARD 5 GRAND BOULEVARD 5 FULLER PARK 5 FULLER PARK 6 FORAND BOULEVARD 7 FULLER PARK 7 FULLER PARK 8 FULLER PARK 8 FULLER PARK 9 FORAND BOULEVARD 9 FORAND BOULEVARD 1 WASHINGTON PARK 1 WASHINGTON PARK 1 WASHINGTON PARK 2 WASHINGTON PARK 3 WASHINGTON PARK 3 WASHINGTON PARK 3 WASHINGTON PARK 4 WASHINGTON PARK 5 WASHINGTON PARK 6 WASHINGTON PARK 7 WASHINGTON PARK 8 WASHINGTON PARK 9 WASHINGTON PARK 9 DOUGLAS 9 GRAND BOULEVARD 1 GRAND BOULEVARD | Partially Verified Unverified - Verified - Partially Verified - Verified - Verified - Unverified - | 4/2/2004 |
| 20-03-316-019-0000 20-03-121-025-0000 20-03-121-025-0000 20-04-206-040-0000 20-04-222-018-0000 20-03-308-011-0000 20-03-313-009-0000 20-03-318-008-0000 20-03-418-008-0000 20-03-418-008-0000 20-03-418-018-0000 20-09-419-018-0000 20-09-419-018-0000 20-09-419-018-0000 20-09-202-027-0000 20-16-204-029-0000 20-16-204-029-0000 20-16-206-055-0000 20-16-207-034-0000 20-16-207-034-0000 20-16-207-034-0000 20-16-207-034-0000 20-16-207-034-0000 20-16-207-034-0000 20-16-207-034-0000 20-16-207-034-0000 20-16-207-034-0000 20-16-207-034-0000 20-16-207-034-0000 20-16-207-034-0000 20-13-34-303-017-0000 20-03-407-023-00000 20-03-407-023-00000 20-13-34-306-016-0000 | 4516 S CALUMET AVE 4218 5 PRAIRIE AVE 43935 S DEARBORN ST 4215 5 PRINCETON AVE 4228 S CALUMET AVE 4241 S PRAIRIE AVE 4441 S MICHIGAN AVE 4525 S WABASH AVE 621 E 45TH ST 424 E 47TH ST 4108 S CALUMET AVE 4350 S WABASH AVE 5108 S PRINCETON AVE 5310 S LA SALLE ST 424 E 46TH PL 4755 S PRINCETON AVE 5548 S PERRY AVE 5548 S LAFAYETTE AVE 5548 S LAFAYETTE AVE 5647 S LAFAYETTE 5 | Owned by City | RM-5 RM-5 RM-5 RM-5 RM-5 RM-5 RM-5 RM-5 | 3 GRAND BOULEVARD 3 FULLER PARK 3 FULLER PARK 3 FULLER PARK 3 FULLER PARK 3 WASHINGTON PARK 3 GRAND BOULEVARD 3 GRAND BOULEVARD 3 GRAND BOULEVARD 3 GRAND BOULEVARD | Partially Verified Unverified - Partially Verified - Verified - Verified - Unverified - | 4/2/2004 |
| 20-03-316-019-0000 20-03-121-025-0000 20-03-123-010-0000 20-04-206-040-0000 20-04-222-018-0000 20-03-308-011-0000 20-03-313-009-0000 20-03-313-009-0000 20-03-313-009-0000 20-03-418-008-0000 20-03-418-008-0000 20-03-419-018-0000 20-09-400-016-0000 20-09-400-016-0000 20-09-202-027-0000 20-16-204-029-0000 20-16-206-055-0000 20-16-206-055-0000 20-16-207-034-0000 20-16-207-034-0000 20-16-207-034-0000 20-16-207-034-0000 20-16-207-034-0000 20-16-207-034-0000 20-13-34-30-017-0000 20-3-407-023-0000 20-13-34-30-016-00000 17-34-309-049-0000 | 4516 S CALUMET AVE 4218 5 PRAIRIE AVE 4643 5 CALUMET AVE 3935 S DEARBORN ST 4215 5 PRINCETON AVE 4228 5 CALUMET AVE 4441 S MICHIGAN AVE 4428 S CALUMET AVE 4441 S MICHIGAN AVE 4525 S WABASH AVE 621 E 45TH ST 424 E 47TH ST 4108 5 CALUMET AVE 4250 S WABASH AVE 5108 S PRINCETON AVE 5310 S LA SALLE ST 424 E 46TH PL 4755 S PRINCETON AVE 5340 S LA SALLE ST 545 S PERRY AVE 5548 S PERRY AVE 5548 S PERRY AVE 5548 S LAFAYETTE AVE 5563 S LAFAYETTE AVE 5667 S LAFAYETTE AVE 5667 S LAFAYETTE AVE 5675 S LAFAYETTE AVE 5676 S | Owned by City | RM-5 RM-5 RM-5 RM-5 PD 1143 RS-3 RM-5 RM-5 RM-5 RM-5 RM-5 RM-5 RM-5 RM-5 | 3 GRAND BOULEVARD 4 GRAND BOULEVARD 5 GRAND BOULEVARD 5 GRAND BOULEVARD 6 GRAND BOULEVARD 7 GRAND BOULEVARD 7 GRAND BOULEVARD 8 FULLER PARK 8 FULLER PARK 9 FULLER PARK 9 FULLER PARK 1 FULLER PARK 1 FULLER PARK 1 WASHINGTON PARK 1 WASHINGTON PARK 1 WASHINGTON PARK 2 WASHINGTON PARK 3 WASHINGTON PARK 3 WASHINGTON PARK 4 WASHINGTON PARK 5 WASHINGTON PARK 6 WASHINGTON PARK 6 WASHINGTON PARK 7 WASHINGTON PARK 8 WASHINGTON PARK 9 WASHINGTON PARK 9 WASHINGTON PARK 1 WASHINGTON PARK 1 WASHINGTON PARK 1 WASHINGTON PARK 2 WASHINGTON PARK 3 WASHINGTON PARK 4 WASHINGTON PARK 5 WASHINGTON PARK 6 GRAND BOULEVARD 6 GRAND BOULEVARD 7 GRAND BOULEVARD 7 GRAND BOULEVARD 7 DOUGLAS | Partially Verified Unverified - Unverified - Unverified - Verified Unverified - Verified - Unverified - | 4/2/2004 |
| 20-03-316-019-0000 20-03-121-025-0000 20-03-121-025-0000 20-04-206-040-0000 20-04-206-040-0000 20-03-122-036-0000 20-03-308-011-0000 20-03-318-009-0000 20-03-418-008-0000 20-03-418-008-0000 20-03-118-034-0000 20-03-118-034-0000 20-03-118-034-0000 20-03-118-034-0000 20-03-12-016-0000 20-03-12-016-0000 20-03-202-0000 20-16-205-033-0000 20-16-205-033-0000 20-16-207-038-0000 20-16-207-038-0000 20-16-207-038-0000 20-16-207-038-0000 20-16-207-038-0000 20-16-207-038-0000 20-16-207-038-0000 20-16-207-038-0000 20-16-207-038-0000 20-16-207-038-0000 20-16-207-038-0000 21-34-303-017-0000 20-03-407-023-0000 21-34-306-016-0000 21-34-306-016-0000 21-34-306-016-0000 21-34-306-016-0000 21-34-309-049-0000 20-04-403-004-0000 | 4516 S CALUMET AVE 4218 S PRAIRIE AVE 4218 S PRAIRIE AVE 3935 S DEARBORN ST 4215 S PRINCETON AVE 4228 S CALUMET AVE 4241 S MICHIGAN AVE 4525 S WABASH AVE 621 E 45TH ST 424 E 47TH ST 426 E 47TH ST 427 S PRINCETON AVE 4555 S WABASH AVE 5108 S PRINCETON AVE 5108 S PRINCETON AVE 5467 S WERNYORTH AVE 5548 S PRINCETON AVE 5547 S WERNYORTH AVE 5548 S LAFAVETTE AVE 5647 S LAFAVETTE AVE 5648 S LAFAVETTE AVE 5647 S LAFAVETTE AVE 5657 S LAFAVETTE AVE 12 E 36TH PL 431 E 44TH ST 4322 S VERNON AVE 17 E 36TH PL 3661 S INDIANA AVE 217 W 43RD PL | Owned by City | RM-5 RM-5 RM-5 RM-5 RM-5 RM-5 RM-5 RM-5 | 3 GRAND BOULEVARD 4 GRAND BOULEVARD 5 FULLER PARK 5 FULLER PARK 7 EVILER PARK 8 WASHINGTON PARK 9 WASHINGTON PARK 9 WASHINGTON PARK 10 WASHING | Partially Verified Unverified - Verified - Partially Verified - Verified - Verified - Unverified - | 4/2/2004 |
| 20-03-316-019-0000 20-03-121-025-0000 20-03-121-025-0000 20-04-206-040-0000 20-04-222-018-0000 20-03-308-011-0000 20-03-308-011-0000 20-03-318-009-0000 20-03-418-008-0000 20-03-418-008-0000 20-03-418-018-0000 20-09-419-018-0000 20-09-419-018-0000 20-09-419-018-0000 20-09-202-027-0000 20-16-205-033-0000 20-16-206-055-0000 20-16-207-034-0000 20-16-207-034-0000 20-16-207-034-0000 20-16-207-038-0000 20-16-207-038-0000 20-13-43-03-017-0000 20-03-440-025-0000 17-34-308-016-0000 17-34-309-049-00000 21-034-300-0400000 20-04-403-000000000000000000000000000000 | 4516 S CALUMET AVE 4218 S PRAIRIE AVE 43935 S DEARBORN ST 4215 S PRINCETON AVE 4228 S CALUMET AVE 4241 S PRINCETON AVE 4228 S CALUMET AVE 4441 S MICHIGAN AVE 4525 S WABASH AVE 621 E 45TH ST 42 E 4 ATTH ST 4108 S CALUMET AVE 4250 S WABASH AVE 5108 S PRINCETON AVE 5310 S LA SALLE ST 424 E 46TH PL 4755 S PRINCETON AVE 5548 S PERRY AVE 5548 S LAFAYETTE AVE 5548 S LAFAYETTE AVE 5647 S LAFAYETTE AVE 12 E 36TH PL 3316 S LAFAYETTE AVE 12 E 36TH PL 3616 S INDIANA AVE 217 W 43RD PL 4738 S PRINCETON AVE | Owned by City | RM-5 RM-5 RM-5 RM-5 RM-5 RM-5 RM-5 RM-5 | 3 GRAND BOULEVARD 3 FULLER PARK 4 FULLER PARK 5 GRAND BOULEVARD 7 FULLER PARK 7 WASHINGTON PARK 8 WASHINGTON PARK 9 WASHINGTON PARK 9 WASHINGTON PARK 1 WASHINGTON PARK 1 WASHINGTON PARK 1 WASHINGTON PARK 2 WASHINGTON PARK 3 WASHINGTON PARK 3 WASHINGTON PARK 4 WASHINGTON PARK 5 WASHINGTON PARK 6 WASHINGTON PARK 7 WASHINGTON PARK 8 WASHINGTON PARK 9 WASH | Partially Verified Unverified - Verified - Verified - Unverified - | 4/2/2004 |
| 20-03-316-019-0000 20-03-121-025-0000 20-03-323-010-0000 20-04-206-040-0000 20-04-222-018-0000 20-03-308-011-0000 20-03-313-009-0000 20-03-313-009-0000 20-03-313-009-0000 20-03-418-008-0000 20-03-422-018-0000 20-03-418-018-0000 20-03-418-018-0000 20-03-419-018-0000 20-09-400-016-0000 20-09-419-018-0000 20-09-202-027-0000 20-16-206-055-0000 20-16-206-055-0000 20-16-207-034-0000 20-16-207-034-0000 20-16-207-034-0000 20-16-207-034-0000 20-13-34-303-017-0000 20-03-407-023-0000 20-03-407-023-0000 21-33-43-03-016-00000 17-34-309-049-0000 20-09-201-050-0000 21-09-201-050-0000 | 4516 S CALUMET AVE 4218 S PRAIRIE AVE 4218 S PRAIRIE AVE 43935 S DEARBORN ST 4215 S PRINCETON AVE 4228 S CALUMET AVE 4241 S MICHIGAN AVE 4228 S CALUMET AVE 4441 S MICHIGAN AVE 4251 S WABASH AVE 621 E 45TH ST 424 E 47TH ST 420 S WABASH AVE 5108 S PRINCETON AVE 5310 S LA SALLE ST 424 E 46TH PL 4755 S PRINCETON AVE 5548 S PERRY AVE 5548 S PERRY AVE 5548 S LAFAYETTE AVE 5548 S LAFAYETTE AVE 5631 S LAFAYETTE AVE 12 E 36TH PL 431 E 44TH ST 4322 S VERNON AVE 17 E 36TH PL 4738 S PRINCETON AVE 4738 S PRINCETON AVE 4738 S PRINCETON AVE | Owned by City | RM-5 RM-5 RM-5 RM-5 RM-5 PD 1143 RS-3 RM-5 RM-5 RM-5 RM-5 RM-5 RT-4 RT-4 RT-4 RT-4 RT-4 RT-5 RM-5 RM-5 RM-5 RM-5 RM-5 RM-5 RM-5 RM | 3 GRAND BOULEVARD 4 GRAND BOULEVARD 5 GRAND BOULEVARD 5 GRAND BOULEVARD 6 GRAND BOULEVARD 7 FULLER PARK 7 FULLER PARK 8 FULLER PARK 9 FULLER PARK 9 FULLER PARK 9 WASHINGTON PARK 9 WASHINGTON PARK 9 WASHINGTON PARK 10 WASHINGTON PARK 10 WASHINGTON PARK 10 WASHINGTON PARK 11 WASHINGTON PARK 12 WASHINGTON PARK 13 WASHINGTON PARK 14 WASHINGTON PARK 15 WASHINGTON PARK 16 WASHINGTON PARK 17 WASHINGTON PARK 18 WASHINGTON PARK 18 WASHINGTON PARK 19 WASHINGTON PARK 20 WASHINGTON PARK 3 WASHINGTON PARK 3 WASHINGTON PARK 4 WASHINGTON PARK 5 WASHINGTON PARK 5 WASHINGTON PARK 6 WASHINGTON PARK 7 WASHINGTON PARK | Partially Verified Unverified - Verified - Verified - Unverified - | 4/2/2004 |
| 20-03-316-019-0000 20-03-121-025-0000 20-03-123-010-0000 20-04-206-040-0000 20-04-226-018-0000 20-03-122-036-0000 20-03-308-011-0000 20-03-318-009-0000 20-03-418-008-0000 20-03-418-008-0000 20-03-416-013-0000 20-03-116-013-0000 20-03-116-013-0000 20-03-121-016-0000 20-03-202-0000 20-03-202-0000 20-16-205-033-0000 20-16-205-033-0000 20-16-207-038-0000 20-16-207-038-0000 20-16-207-038-0000 20-16-207-038-0000 20-16-207-038-0000 21-34-303-017-0000 20-03-407-023-0000 21-34-303-017-0000 20-03-407-023-0000 20-03-407-023-0000 20-03-407-023-0000 20-03-407-023-0000 20-03-407-023-0000 20-03-407-023-0000 20-03-407-023-0000 20-03-407-023-0000 20-03-407-023-0000 20-03-407-023-0000 20-03-407-023-0000 20-03-407-023-0000 20-03-407-023-0000 20-03-407-023-0000 20-03-407-023-0000 20-03-407-023-0000 20-03-407-03-0000 20-03-407-03-0000 | 4516 S CALUMET AVE 4218 S PRAIRIE AVE 4218 S PRAIRIE AVE 4393 S DEARBORN ST 4215 S PRINCETON AVE 4228 S CALUMET AVE 4241 S MICHIGAN AVE 44525 S WABASH AVE 621 E 45TH ST 424 E 47TH ST 426 E 47TH ST 427 S PRINCETON AVE 4250 S WABASH AVE 5108 S PRINCETON AVE 5108 S PRINCETON AVE 5108 S PRINCETON AVE 5467 S WENTWORTH AVE 5548 S PERRY AVE 5548 S LAFAYETTE AVE 5647 S LAFAYETTE AVE 5647 S WENTWORTH AVE 5648 S LAFAYETTE AVE 5647 S LAFAYETTE AVE 5646 S LAFAYETTE AVE 5647 S LAFAYETTE AVE 5637 S LAFAYETTE AVE 5647 S LAFAYETTE AVE 5648 S LAFAYETTE AVE 5649 S LAFAYETTE AVE 5641 S LAFAYETTE AVE 5637 S LAFAYETTE AVE 12 E 36TH PL 431 E 44TH ST 431 E 44TH ST 432 S VERNON AVE 17 E 36TH PL 4738 S PRINCETON AVE 4738 S PRINCETON AVE 4957 S PRAIRIE AVE | Owned by City | RM-5 RM-5 RM-5 RM-5 RM-5 RM-5 RM-5 RM-5 | 3 GRAND BOULEVARD 3 FULLER PARK 4 FULLER PARK 5 FULLER PARK 5 WASHINGTON PARK 5 WASHINGTON PARK 6 WASHINGTON PARK 7 WASHINGTON PARK 8 WASHINGTON PARK 9 WASHINGTON PARK 9 WASHINGTON PARK 10 WASHINGTON PARK 11 WASHINGTON PARK 11 WASHINGTON PARK 12 WASHINGTON PARK 13 WASHINGTON PARK 14 WASHINGTON PARK 15 WASHINGTON PARK 15 WASHINGTON PARK 16 WASHINGTON PARK 17 WASHINGTON PARK 18 WASHINGTON PARK | Partially Verified Unverified - Verified - Verified - Verified - Verified - Verified - Unverified - | 4/2/2004 |
| 20-03-316-019-0000 20-03-121-025-0000 20-03-121-025-0000 20-04-206-040-0000 20-04-222-018-0000 20-03-122-036-0000 20-03-308-011-0000 20-03-313-009-0000 20-03-318-008-0000 20-03-418-008-0000 20-03-418-008-0000 20-09-400-016-0000 20-09-409-016-0000 20-09-419-018-0000 20-09-419-018-0000 20-09-202-027-0000 20-16-204-029-0000 20-16-206-035-0000 20-16-206-035-0000 20-16-207-034-0000 20-16-207-034-0000 20-16-207-034-0000 20-16-207-034-0000 20-13-34-309-049-0000 21-34-30-017-0000 20-03-407-025-0000 21-34-309-049-0000 20-03-407-025-0000 21-34-309-049-0000 20-03-0000 20-01-016-016-0000 21-31-35-0000 20-01-016-016-0000 20-01-016-016-0000 20-01-016-016-0000 20-01-016-016-0000 20-01-016-016-0000 20-01-015-00000 20-01-015-00000 20-01-015-00000 20-01-015-00000 20-01-015-00000 20-01-015-00000 20-01-015-00000 20-01-015-00000 | 4516 S CALUMET AVE 4218 5 PRAIRIE AVE 4643 S CALUMET AVE 3935 S DEARBORN ST 4215 5 PRINCETON AVE 4228 S CALUMET AVE 4241 S MCHIGAN AVE 4421 S MCHIGAN AVE 4525 S WABASH AVE 621 E 45TH ST 42 E 4 ATTH ST 4108 S CALUMET AVE 5108 S PRINCETON AVE 5310 S LA SALLE ST 424 E 46TH PL 4755 S PRINCETON AVE 5548 S PERRY AVE 5548 S LAFAYETTE AVE 5548 S LAFAYETTE AVE 5547 S LAFAYETTE AVE 5647 S PRAIRIE AVE 5162 S CALUMET AVE 5162 S CALUMET AVE 5162 S CALUMET AVE | Owned by City | RM-5 RM-5 RM-5 RM-5 RM-5 RM-5 RM-5 RM-5 | 3 GRAND BOULEVARD 4 GRAND BOULEVARD 5 GRAND BOULEVARD 5 GRAND BOULEVARD 6 GRAND BOULEVARD 7 GRAND GRAN | Partially Verified Unverified - Unverified - Unverified - Verified Unverified - Verified Verified - Unverified - | 4/2/2004 |
| 20-03-316-019-0000 20-03-121-025-0000 20-03-123-010-0000 20-04-226-040-0000 20-04-226-040-0000 20-03-122-036-0000 20-03-308-011-0000 20-03-318-009-0000 20-03-418-038-0000 20-03-418-038-0000 20-03-418-038-0000 20-03-118-034-0000 20-03-118-034-0000 20-03-118-034-0000 20-03-118-034-0000 20-03-121-018-0000 20-03-121-018-0000 20-03-02-027-0000 20-16-205-033-0000 20-16-205-033-0000 20-16-205-038-0000 20-16-207-038-0000 20-16-207-038-0000 20-16-207-038-0000 20-16-207-038-0000 20-16-207-038-0000 20-16-207-038-0000 20-16-207-038-0000 20-16-207-038-0000 20-16-207-038-0000 20-16-207-038-0000 20-16-207-038-0000 20-16-207-038-0000 20-16-207-038-0000 20-16-207-038-0000 20-16-207-038-0000 20-16-207-038-0000 20-03-407-023-0000 20-03-407-023-0000 20-03-407-030-0000 20-03-403-004-0000 20-03-0402-0000 20-03-0402-0000 20-03-040-0000 20-03-040-0000 20-03-040-0000 | 4516 S CALUMET AVE 4218 S PRAIRIE AVE 4218 S PRAIRIE AVE 4393 S DEARBORN ST 4215 S PRINCETON AVE 4228 S CALUMET AVE 4241 S MICHIGAN AVE 4228 S CALUMET AVE 4441 S MICHIGAN AVE 4252 S WABASH AVE 621 E 45TH ST 424 E 47TH ST 426 E 47TH ST 427 S WABASH AVE 5108 S PRINCETON AVE 5310 S LA SALLE ST 424 E 46TH PL 4755 S PRINCETON AVE 5548 S PERRY AVE 5548 S PERRY AVE 5548 S LAFAYETTE AVE 5548 S LAFAYETTE AVE 5631 S LAFAYETTE AVE 5632 S LAFAYETTE AVE 5631 S LAFAYETTE AVE 5632 S LAFAYETTE AVE 5633 S PRINCETON AVE 4738 S PRINCETON AVE 4957 S PRAIRIE AVE 5162 S CALUMET AVE 5145 S PRINCETON AVE | Owned by City | RM-5 RM-5 RM-5 RM-5 RM-5 RM-5 RM-5 RM-5 | 3 GRAND BOULEVARD 4 GRAND BOULEVARD 5 GRAND BOULEVARD 5 GRAND BOULEVARD 6 GRAND BOULEVARD 7 SELLER PARK 7 SELLER PARK 8 ENGLEWOOD 7 WASHINGTON PARK 8 WASHINGTON PARK 9 WASHINGTON PARK 10 WASHINGTON PARK 11 WASHINGTON PARK 12 WASHINGTON PARK 13 WASHINGTON PARK 14 WASHINGTON PARK 15 WASHINGTON PARK 16 WASHINGTON PARK 17 WASHINGTON PARK 18 WASHINGTON PARK 18 WASHINGTON PARK 28 WASHINGTON PARK 39 WASHINGTON PARK 40 WASHINGTON PARK 40 WASHINGTON PARK 51 WASHINGTON PARK 51 WASHINGTON PARK 52 WASHINGTON PARK 53 WASHINGTON PARK 54 WASHINGTON PARK 55 WASHINGTON PARK 56 WASHINGTON PARK 57 WASHINGTON PARK 57 WASHINGTON PARK 58 WASHINGTON PARK 59 WASHINGTON PARK 59 WASHINGTON PARK 59 WASHINGTON PARK 59 WASHINGTON PARK 50 WASHINGTON | Partially Verified Unverified - Verified - Verified - Unverified - | 4/2/2004 |
| 20-03-316-019-0000 20-03-121-025-0000 20-03-123-010-0000 20-04-206-040-0000 20-04-226-018-0000 20-03-122-036-0000 20-03-308-011-0000 20-03-318-009-0000 20-03-318-009-0000 20-03-418-008-0000 20-03-418-008-0000 20-03-416-013-0000 20-03-416-013-0000 20-03-419-016-0000 20-03-421-016-0000 20-03-421-016-0000 20-03-421-016-0000 20-16-205-033-0000 20-16-205-033-0000 20-16-207-038-0000 20-16-207-038-0000 20-16-207-038-0000 20-16-207-038-0000 20-16-207-038-0000 20-16-207-038-0000 20-16-207-038-0000 20-16-207-038-0000 20-16-207-038-0000 20-13-43-036-016-0000 17-34-309-049-0000 20-03-400-025-0000 20-03-400-025-0000 20-10-116-016-0000 20-10-116-016-0000 20-10-116-016-0000 20-09-410-025-0000 20-09-410-025-0000 20-09-416-003-0000 | 4516 S CALUMET AVE 4218 S PRAIRIE AVE 4218 S PRAIRIE AVE 4393 S DEARBORN ST 4215 S PRINCETON AVE 4228 S CALUMET AVE 4228 S CALUMET AVE 4441 S MICHIGAN AVE 4525 S WABASH AVE 621 E 45TH ST 424 E 47TH ST 4108 S CALUMET AVE 4250 S WABASH AVE 5108 S PRINCETON AVE 5310 S LA SALLE ST 424 E 46TH PL 4755 S PRINCETON AVE 5547 S WENTWORTH AVE 5548 S PERRY AVE 5548 S LAFAVETTE AVE 5647 S LAFAVETTE AVE 5648 S LAFAVETTE AVE 5649 S LAFAVETTE AVE 5657 S LAFAVETTE AVE 5165 S LAFAVETTE AVE 5165 S CALUMET AVE 5145 S PRINCETON AVE 5152 S CALUMET AVE 5145 S PRINCETON AVE 5257 S PRINCETON AVE 5257 S PRINCETON AVE | Owned by City | RM-5 RM-5 RM-5 RM-5 RM-5 RM-5 RM-5 RM-5 | 3 GRAND BOULEVARD 3 FULLER PARK 4 FULLER PARK 5 ENGLEWOOD 5 WASHINGTON PARK 5 WASHINGTON PARK 5 WASHINGTON PARK 6 WASHINGTON PARK 7 WASHINGTON PARK 8 WASHINGTON PARK 9 WASHINGTON PARK 9 WASHINGTON PARK 10 WASHINGTON PARK 11 WASHINGTON PARK 11 WASHINGTON PARK 12 WASHINGTON PARK 13 GRAND BOULEVARD 13 GRAND BOULEVARD 14 GRAND BOULEVARD 15 GRAND BOULEVARD 16 GRAND BOULEVARD 17 WASHINGTON PARK 17 WASHINGTON PARK 18 FULLER PARK | Partially Verified Unverified - Verified - Verified - Verified - Verified - Verified - Unverified - | 4/2/2004 |
| 20-03-316-019-0000 20-03-121-025-0000 20-03-121-025-0000 20-04-226-040-0000 20-04-226-018-0000 20-03-122-036-0000 20-03-308-011-0000 20-03-313-009-0000 20-03-418-008-0000 20-03-418-008-0000 20-03-418-008-0000 20-03-416-013-0000 20-09-410-016-0000 20-09-419-018-0000 20-09-419-018-0000 20-16-204-029-0000 20-16-206-055-0000 20-16-206-055-0000 20-16-207-034-0000 20-16-207-034-0000 20-16-207-034-0000 20-16-207-034-0000 20-13-34-309-049-0000 20-03-407-023-0000 20-03-407-023-0000 20-03-407-023-0000 20-03-407-023-0000 20-03-407-023-0000 20-03-407-023-0000 20-03-407-023-0000 20-03-407-023-0000 20-03-407-023-0000 20-03-407-023-0000 20-03-407-023-0000 20-03-407-023-0000 20-03-407-023-0000 20-03-407-023-0000 20-03-407-023-0000 20-03-407-023-0000 20-03-407-035-035-0000 20-03-416-003-0000 20-03-416-003-0000 20-03-416-003-0000 20-03-416-003-0000 20-03-416-003-0000 | 4516 S CALUMET AVE 4218 5 PRAIRIE AVE 4643 S CALUMET AVE 3935 S DEARBORN ST 4215 5 PRINCETON AVE 4228 S CALUMET AVE 4241 S MCHIGAN AVE 4421 S MCHIGAN AVE 4525 S WABASH AVE 621 E 45TH ST 42 E 47TH ST 4108 S CALUMET AVE 4250 S WABASH AVE 5108 S PRINCETON AVE 5310 S LA SALLE ST 424 E 46TH PL 4755 S PRINCETON AVE 5545 S PRINCETON AVE 5547 S WENTWORTH AVE 5548 S PERRY AVE 5548 S LAFAYETTE AVE 5546 S LAFAYETTE AVE 5647 S PARINCETON AVE 4957 S PRAIRIE AVE 5162 S CALUMET AVE 5162 S CALUMET AVE 5163 S FRINCETON AVE 5309 S S HINLOS AVE | Owned by City | RM-5 RM-5 RM-5 RM-5 RM-5 PD 1143 RS-3 RM-5 RM-5 RM-5 RM-5 RM-5 RM-4 RT-4 B3-3 RM-5 RM-5 RM-5 RM-5 RM-5 RM-5 RM-5 RM-5 | 3 GRAND BOULEVARD 4 GRAND BOULEVARD 5 GRAND BOULEVARD 5 GRAND BOULEVARD 6 GRAND BOULEVARD 7 GRAND BOULEVARD 7 GRAND BOULEVARD 7 GRAND BOULEVARD 7 FULLER PARK 8 FULLER PARK 9 WASHINGTON PARK 9 WASHINGTON PARK 10 FULLER PARK | Partially Verified Unverified - | 4/2/2004 |
| 20-03-316-019-0000 20-03-121-025-0000 20-03-123-010-0000 20-04-206-040-0000 20-04-226-018-0000 20-03-122-036-0000 20-03-308-011-0000 20-03-318-009-0000 20-03-418-038-0000 20-03-418-038-0000 20-03-418-038-0000 20-03-118-034-0000 20-03-118-034-0000 20-03-118-034-0000 20-03-118-034-0000 20-03-121-016-0000 20-03-202-027-0000 20-16-205-033-0000 20-16-205-033-0000 20-16-207-038-0000 20-16-207-038-0000 20-16-207-038-0000 20-16-207-038-0000 20-13-34-303-017-0000 20-03-407-023-0000 21-34-303-017-0000 20-03-407-023-0000 20-03-407-023-0000 20-03-407-035-0000 20-03-407-035-0000 20-03-407-035-0000 20-03-407-035-0000 20-03-407-035-0000 20-03-407-035-0000 20-03-407-035-0000 20-03-407-035-0000 20-03-407-035-0000 20-03-407-035-0000 20-03-407-030-0000 20-03-416-003-0000 20-03-410-025-0000 20-03-110-035-0000 20-03-110-035-0000 | 4516 S CALUMET AVE 4218 S PRAIRIE AVE 4218 S PRAIRIE AVE 4043 S CALUMET AVE 3935 S DEARBORN ST 4215 S PRINCETON AVE 4228 S CALUMET AVE 4441 S MICHIGAN AVE 4521 S WABASH AVE 621 E 45TH ST 424 E 47TH ST 420 S CALUMET AVE 450 S WABASH AVE 5108 S PRINCETON AVE 5310 S LA SALLE ST 424 E 46TH PL 4755 S PRINCETON AVE 5340 S PRINCETON AVE 5547 S WENTWORTH AVE 5548 S PERRY AVE 5548 S LAFAYETTE AVE 5641 S LAFAYETTE AVE 5631 S LAFAYETTE AVE 5631 S LAFAYETTE AVE 5631 S LAFAYETTE AVE 5631 S LAFAYETTE AVE 5632 S LAFAYETTE AVE 5633 S LAFAYETTE AVE 5647 S LAFAYETTE AVE 5647 S LAFAYETTE AVE 5648 S JAFAYETTE AVE 5649 S JAFAYETTE AVE 5649 S JAFAYETTE AVE 5641 S LAFAYETTE AVE 5645 S LAFAYETTE AVE 5645 S LAFAYETTE AVE 5645 S LAFAYETTE AVE 5647 S LAFAYETTE AVE 5648 S JAFAYETTE AVE 5648 S JAFAYETTE AVE 5649 S JAFAYETTE AVE 5649 S JAFAYETTE AVE 5641 S INDIANA AVE 217 W 43RD PL 4738 S PRINCETON AVE 4350 S SPRINCETON AVE 5309 S SHINCETON AVE 5309 S SHINCIANO AVE | Owned by City | RM-5 RM-5 RM-5 RM-5 RM-5 RM-5 RM-5 RM-5 | 3 GRAND BOULEVARD 3 FULLER PARK 4 FULLER PARK 5 FULLER PARK 5 WASHINGTON PARK 6 WASHINGTON PARK 7 WASHINGTON PARK 8 WASHINGTON PARK 9 WASHINGTON PARK 9 WASHINGTON PARK 10 WASHINGTON PARK 10 WASHINGTON PARK 11 WASHINGTON PARK 12 WASHINGTON PARK 13 WASHINGTON PARK 14 WASHINGTON PARK 15 GRAND BOULEVARD 16 GRAND BOULEVARD 17 GRAND BOULEVARD 18 GRAND BOULE | Partially Verified Unverified - Verified - Verified - Unverified - | 4/2/2004 |
| 20-03-316-019-0000 20-03-121-025-0000 20-03-123-010-0000 20-04-206-040-0000 20-04-206-040-0000 20-03-308-011-0000 20-03-318-009-0000 20-03-318-008-0000 20-03-418-008-0000 20-03-418-008-0000 20-03-418-008-0000 20-03-419-018-0000 20-03-419-018-0000 20-03-419-018-0000 20-03-421-016-0000 20-03-421-016-0000 20-03-421-016-0000 20-16-205-033-0000 20-16-206-035-0000 20-16-207-038-0000 20-16-207-038-0000 20-16-207-038-0000 20-16-207-038-0000 20-16-207-038-0000 20-16-207-038-0000 20-16-207-038-0000 20-16-207-038-0000 20-16-207-038-0000 20-10-307-0000 20-03-400-025-0000 17-34-309-049-0000 20-03-400-025-0000 20-10-116-016-0000 20-10-116-016-0000 20-09-410-025-0000 20-09-410-025-0000 20-09-416-003-0000 20-09-416-003-0000 20-10-310-031-00000 20-10-310-030-00000 20-10-311-031-00000 20-10-311-020-00000 | 4516 S CALUMET AVE 4218 S PRAIRIE AVE 4218 S PRAIRIE AVE 4393 S DEARBORN ST 4215 S PRINCETON AVE 4228 S CALUMET AVE 4241 S MICHIGAN AVE 4421 S MICHIGAN AVE 4525 S WABASH AVE 621 E 45TH ST 424 E 47TH ST 4108 S CALUMET AVE 4250 S WABASH AVE 5108 S PRINCETON AVE 5108 S PRINCETON AVE 5108 S PRINCETON AVE 5528 S PRINCETON AVE 5528 S PRINCETON AVE 5528 S LAFAVETTE AVE 5547 S WENTWORTH AVE 5548 S LAFAVETTE AVE 5647 S WENTWORTH AVE 5548 S LAFAVETTE AVE 5647 S LAFAVETTE AVE 5148 S PRINCETON AVE 4728 S PRINCETON AVE 4728 S PRINCETON AVE 5145 S PRINCETON AVE 5145 S PRINCETON AVE 5340 S SINDIANA AVE 53414 S INDIANA AVE 53416 S PRAIRIE AVE | Owned by City | RM-5 RM-5 RM-5 RM-5 RM-5 RM-5 RM-5 RM-5 | 3 GRAND BOULEVARD 3 FULLER PARK 4 FULLER PARK 5 ENGLEWOOD 5 WASHINGTON PARK 5 WASHINGTON PARK 6 WASHINGTON PARK 7 WASHINGTON PARK 8 WASHINGTON PARK 9 WASHINGTON PARK 9 WASHINGTON PARK 10 WASHINGTON PARK 11 WASHINGTON PARK 11 WASHINGTON PARK 12 WASHINGTON PARK 13 FULLER PARK 14 FULLER PARK 15 FULLER PARK 15 FULLER PARK 16 FULLER PARK 17 FULLER PARK 17 FULLER PARK 18 WASHINGTON PARK 28 WASHINGTON PARK 38 WASHINGTON PARK 39 WASHINGTON PARK 30 WASHINGTON PARK | Partially Verified Unverified - Verified - Verified - Verified - Unverified - | 4/2/2004 |
| 20-03-316-019-0000 20-03-121-025-0000 20-03-121-025-0000 20-04-206-040-0000 20-04-222-018-0000 20-03-308-011-0000 20-03-313-009-0000 20-03-313-009-0000 20-03-318-038-0000 20-03-418-008-0000 20-03-418-008-0000 20-03-418-018-0000 20-09-419-018-0000 20-09-419-018-0000 20-09-419-018-0000 20-09-202-027-0000 20-16-204-029-0000 20-16-206-055-0000 20-16-207-034-0000 20-16-207-034-0000 20-16-207-034-0000 20-16-207-034-0000 20-16-207-038-0000 20-16-207-038-0000 20-16-207-038-0000 20-16-207-038-0000 20-16-207-038-0000 20-16-207-038-0000 20-16-207-038-0000 20-16-207-038-0000 20-16-207-038-0000 20-16-207-038-0000 20-16-207-038-0000 20-16-207-038-0000 20-16-207-038-0000 20-16-207-038-0000 20-16-207-038-0000 20-16-207-038-0000 20-03-407-023-0000 20-03-407-023-0000 20-03-407-023-0000 20-03-407-023-0000 20-03-410-025-0000 20-03-416-003-0000 20-03-416-003-0000 20-10-310-031-0000 20-10-310-031-0000 20-10-311-020-0000 | 4516 S CALUMET AVE 4218 5 PRAIRIE AVE 4643 S CALUMET AVE 3935 S DEARBORN ST 4215 5 PRINCETON AVE 4228 S CALUMET AVE 4241 S MICHIGAN AVE 4421 S MICHIGAN AVE 44525 S WABASH AVE 621 E 45TH ST 424 E 47TH ST 4108 S CALUMET AVE 4250 S WABASH AVE 5108 S PRINCETON AVE 5310 S LA SALLE ST 424 E 46TH PL 4755 S PRINCETON AVE 5647 S WENTWORTH AVE 5548 S PERRY AVE 5548 S LAFAYETTE AVE 5546 S LAFAYETTE AVE 5647 S LAFAYETTE AVE 518 S LAFAYETTE AVE 518 S LAFAYETTE AVE 518 S AFRINCETON AVE 4957 S PRAIRIE AVE 5162 S CALUMET AVE 5163 S PRINCETON AVE 5309 S S HINLEDS AVE 5309 S S HINLEDS AVE 5308 S INDIANA AVE 5414 S INDIANA AVE 5414 S INDIANA AVE 5414 S INDIANA AVE | Owned by City | RM-5 RM-5 RM-5 RM-5 RM-5 PD 1143 RS-3 RM-5 RM-5 RM-5 RM-5 RM-5 RM-5 RM-5 RM-5 | 3 GRAND BOULEVARD 4 GRAND BOULEVARD 5 FULLER PARK 5 FULLER PARK 6 FULLER PARK 7 WASHINGTON PARK 7 WASHINGTON PARK 8 WASHINGTON PARK 9 WASHINGTON PARK 9 WASHINGTON PARK 10 WASHINGTON PARK 11 WASHINGTON PARK 12 WASHINGTON PARK 13 WASHINGTON PARK 14 WASHINGTON PARK 15 PULLER PARK 16 FULLER PARK 17 FULLER PARK 18 WASHINGTON PARK | Partially Verified Unverified - Verified - Verified - Unverified - Unv | 4/2/2004 |
| 20-03-316-019-0000 20-03-121-025-0000 20-03-123-010-0000 20-04-206-040-0000 20-04-226-018-0000 20-03-122-036-0000 20-03-308-011-0000 20-03-318-009-0000 20-03-418-008-0000 20-03-418-008-0000 20-03-418-038-0000 20-03-118-034-0000 20-03-118-034-0000 20-03-118-034-0000 20-03-12-018-0000 20-03-12-018-0000 20-03-12-018-0000 20-03-421-016-0000 20-03-421-016-0000 20-16-205-033-0000 20-16-205-033-0000 20-16-207-038-0000 20-16-207-038-0000 20-16-207-038-0000 20-16-207-038-0000 20-16-207-038-0000 20-13-34-303-017-0000 20-03-407-023-0000 20-03-407-039-0000 20-03-400-050-0000 20-03-400-050-0000 20-03-400-050-0000 20-03-400-050-0000 20-03-400-050-0000 20-03-400-050-0000 20-03-400-050-0000 20-03-10-050-0000 20-03-11-0050-0000 20-03-11-0050-0000 20-03-11-0050-0000 20-01-011-031-0000 20-01-011-0050-0000 20-10-311-020-0000 20-01-131-020-0000 20-01-131-00000000 20-01-131-00000000 | 4516 S CALUMET AVE 4218 S PRAIRIE AVE 4218 S PRAIRIE AVE 4393 S DEARBORN ST 4215 S PRINCETON AVE 4228 S CALUMET AVE 4441 S MICHIGAN AVE 4525 S WABASH AVE 621 E 45TH ST 424 E 47TH ST 420 S CALUMET AVE 4250 S WABASH AVE 5108 S PRINCETON AVE 5310 S LA SALLE ST 424 E 46TH PL 4755 S PRINCETON AVE 5547 S WENTWORTH AVE 5548 S PERRY AVE 5548 S LAFAYETTE AVE 5641 S LAFAYETTE AVE 5651 S LAFAYETTE AVE 5651 S LAFAYETTE AVE 5651 S LAFAYETTE AVE 5651 S LAFAYETTE AVE 5652 S LAFAYETTE AVE 5653 S S SHELDS AVE 5165 S PRAIRIE AVE 5165 S PRAIRIE AVE 5308 S INDIANA AVE 5316 S PRAIRIE AVE 5308 S INDIANA AVE 5316 S PRAIRIE AVE | Owned by City | RM-5 RM-5 RM-5 RM-5 RM-5 RM-5 RM-5 RM-5 | 3 GRAND BOULEVARD 3 FULLER PARK 4 FULLER PARK 5 FULLER PARK 6 WASHINGTON PARK 7 WASHINGTON PARK 7 WASHINGTON PARK 8 WASHINGTON PARK 9 WASHINGTON PARK 9 WASHINGTON PARK 10 WASHINGTON PARK 11 WASHINGTON PARK 12 WASHINGTON PARK 13 WASHINGTON PARK 14 WASHINGTON PARK 15 WASHINGTON PARK 16 GRAND BOULEVARD 17 GRAND BOULEVARD 18 GRAND BOULE | Partially Verified Unverified - Verified - Verified - Verified - Unverified - Unver | 4/2/2004 |
| 20-03-316-019-0000 20-03-121-025-0000 20-03-121-025-0000 20-04-206-040-0000 20-04-206-040-0000 20-03-308-011-0000 20-03-318-009-0000 20-03-318-008-0000 20-03-318-008-0000 20-03-418-008-0000 20-03-418-008-0000 20-03-416-013-0000 20-03-419-018-03000 20-03-419-018-03000 20-03-419-018-03000 20-03-421-016-0000 20-09-202-027-0000 20-16-206-035-0000 20-16-206-035-0000 20-16-207-038-0000 20-16-207-038-0000 20-16-207-038-0000 20-16-207-038-0000 20-16-207-038-0000 20-16-207-038-0000 20-16-207-038-0000 20-16-207-038-0000 20-10-310-035-035-0000 20-09-402-009-0000 20-10-310-031-0000 20-09-410-025-0000 20-09-410-025-0000 20-10-310-031-0000 20-10-310-031-0000 20-10-310-031-0000 20-10-311-020-0000 20-10-111-007-0000 20-10-111-007-0000 20-09-111-007-0000 20-09-111-1007-00000 20-09-111-1007-00000 20-09-111-1007-00000 20-10-111-007-00000 | 4516 S CALUMET AVE 4218 S PRAIRIE AVE 4218 S PRAIRIE AVE 4393 S DEARBORN ST 4215 S PRINCETON AVE 4228 S CALUMET AVE 4241 S MICHIGAN AVE 4241 S MICHIGAN AVE 4525 S WABASH AVE 621 E 45TH ST 424 E 47TH ST 4108 S CALUMET AVE 4250 S WABASH AVE 5108 S PRINCETON AVE 5108 S PRINCETON AVE 5108 S PRINCETON AVE 5528 S PRINCETON AVE 5528 S PRINCETON AVE 5528 S LAFAVETTE AVE 5547 S WENTWORTH AVE 5548 S LAFAVETTE AVE 5647 S WENTWORTH AVE 5548 S LAFAVETTE AVE 5647 S LAFAVETTE AVE 5148 S PRINCETON AVE 472 S GATH PL 4738 S PRINCETON AVE 4757 S PRAIRIE AVE 5145 S PRINCETON AVE 5145 S PRINCETON AVE 5257 S PRINCETON AVE 5308 S SHIELDS AVE 5308 S SHIELDS AVE 5316 S PRAIRIE AVE | Owned by City | RM-5 RM-5 RM-5 RM-5 RM-5 RM-5 RM-5 RM-5 | 3 GRAND BOULEVARD 3 FULLER PARK 4 FULLER PARK 5 ENGLEWOOD 5 WASHINGTON PARK 5 WASHINGTON PARK 6 WASHINGTON PARK 7 WASHINGTON PARK 8 WASHINGTON PARK 9 WASHINGTON PARK 9 WASHINGTON PARK 10 WASHINGTON PARK 11 WASHINGTON PARK 11 WASHINGTON PARK 12 WASHINGTON PARK 13 FULLER PARK 14 FULLER PARK 15 FULLER PARK 15 FULLER PARK 16 FULLER PARK 17 FULLER PARK 17 FULLER PARK 18 WASHINGTON PARK 18 WASHINGTON PARK 19 WASHINGTON PARK 19 FULLER PARK 19 FULLER PARK 10 WASHINGTON | Partially Verified Unverified - Verified - Verified - Verified - Unverified - Unver | 4/2/2004 |
| 20-03-316-019-0000 20-03-121-025-0000 20-03-121-025-0000 20-04-206-040-0000 20-04-222-018-0000 20-03-308-011-0000 20-03-313-009-0000 20-03-313-009-0000 20-03-318-038-0000 20-03-418-008-0000 20-03-418-008-0000 20-03-418-008-0000 20-09-419-018-0000 20-09-419-018-0000 20-09-419-018-0000 20-09-202-027-0000 20-16-204-029-0000 20-16-204-029-0000 20-16-206-055-0000 20-16-207-034-0000 20-16-207-034-0000 20-16-207-034-0000 20-16-207-038-0000 20-16-207-038-0000 20-16-207-038-0000 20-16-207-038-0000 20-16-207-038-0000 20-16-207-038-0000 20-16-207-038-0000 20-16-207-038-0000 20-16-207-038-0000 20-16-207-038-0000 20-16-207-038-0000 20-16-207-038-0000 20-16-207-038-0000 20-16-207-038-0000 20-16-207-038-0000 20-16-207-038-0000 20-03-407-023-0000 20-03-407-023-0000 20-03-407-023-0000 20-09-410-035-035-0000 20-09-416-035-0000 20-09-416-003-0000 20-10-310-031-0000 20-10-310-031-0000 20-10-311-020-0000 20-09-111-020-0000 20-09-111-007-0000 20-09-416-049-0000 | 4516 S CALUMET AVE 4218 5 PRAIRIE AVE 4633 S CALUMET AVE 3935 S DEARBORN ST 4215 5 PRINCETON AVE 4228 S CALUMET AVE 4241 S MCHIGAN AVE 4421 S MCHIGAN AVE 44525 S WABASH AVE 621 E 45TH ST 42 E 4 ATTH ST 4108 S CALUMET AVE 5108 5 PRINCETON AVE 5310 S LA SALLE ST 424 E 46TH PL 4755 5 PRINCETON AVE 5310 S LA SALLE ST 424 E 46TH PL 4755 5 PRINCETON AVE 5548 5 PRRY AVE 5548 S LAFAYETTE AVE 5548 S LAFAYETTE AVE 5546 S LAFAYETTE AVE 5647 S LAFAYETTE AVE 162 S LAFAYETTE AVE 162 S LAFAYETTE AVE 163 S LAFAYETTE AVE 164 S LAFAYETTE AVE 165 S LAFAYETTE AVE 165 S S LAFAYETTE AVE 162 S CALUMET AVE 163 S PRAIRIE AVE 164 S PRINCETON AVE 4957 S PRAIRIE AVE 5165 S PRINCETON AVE 5309 S S HINLOST ON AVE 5309 S S HINLOST ON AVE 5309 S S HINLOST ON AVE 5316 S PRAIRIE AVE | Owned by City | RM-5 RM-5 RM-5 RM-5 RM-5 PD 1143 RS-3 RM-5 RM-5 RM-5 RM-5 RM-5 RM-5 RM-5 RM-5 | 3 GRAND BOULEVARD 4 GRAND BOULEVARD 5 FULLER PARK 5 FULLER PARK 6 FULLER PARK 7 WASHINGTON PARK 7 WASHINGTON PARK 8 WASHINGTON PARK 9 WASHINGTON PARK 9 WASHINGTON PARK 10 WASHINGTON PARK 11 WASHINGTON PARK 12 WASHINGTON PARK 13 WASHINGTON PARK 14 FULLER PARK 15 FULLER PARK 16 FULLER PARK 17 FULLER PARK 18 WASHINGTON PARK 18 WASHINGTON PARK 18 WASHINGTON PARK 18 FULLER PARK 18 FULLER PARK 18 FULLER PARK 19 FULLER PARK 19 FULLER PARK 20 GRAND BOULEVARD 21 FULLER PARK 3 WASHINGTON PARK 3 GRAND BOULEVARD 3 FULLER PARK | Partially Verified Unverified - Verified - Unverified - U | 4/2/2004 |
| 20-03-316-019-0000 20-03-121-025-0000 20-03-123-010-0000 20-04-206-040-0000 20-04-226-018-0000 20-03-308-011-0000 20-03-318-009-0000 20-03-318-008-0000 20-03-418-008-0000 20-03-418-008-0000 20-03-418-008-0000 20-03-418-018-0000 20-03-418-018-0000 20-03-418-018-0000 20-03-418-018-0000 20-03-421-016-0000 20-03-421-016-0000 20-03-421-016-0000 20-03-421-016-0000 20-16-205-033-0000 20-16-205-033-0000 20-16-207-038-0000 20-16-207-038-0000 20-16-207-038-0000 20-16-207-038-0000 20-16-207-038-0000 20-13-34-303-017-0000 20-03-407-023-0000 21-34-306-016-0000 21-34-306-016-0000 21-34-306-016-0000 20-03-407-035-0000 20-03-407-035-0000 20-03-407-035-0000 20-03-407-035-0000 20-03-407-035-0000 20-03-10-035-0000 20-03-10-035-0000 20-03-11-035-0000 20-03-11-035-0000 20-03-11-035-0000 20-03-11-035-0000 20-03-11-035-0000 20-03-11-035-0000 20-03-11-035-0000 20-03-11-035-0000 20-03-11-035-0000 20-03-11-035-0000 20-03-11-035-0000 20-10-111-035-0000 20-10-111-035-0000 | 4516 S CALUMET AVE 4218 S PRAIRIE AVE 4218 S PRAIRIE AVE 4393 S DEARBORN ST 4215 S PRINCETON AVE 4228 S CALUMET AVE 4441 S MICHIGAN AVE 4525 S WABASH AVE 621 E 45TH ST 424 E 47TH ST 420 S CALUMET AVE 4250 S WABASH AVE 5108 S PRINCETON AVE 5310 S LA SALLE ST 424 E 46TH PL 4755 S PRINCETON AVE 5345 S PRINCETON AVE 5547 S WENTWORTH AVE 5548 S PERRY AVE 5548 S LAFAYETTE AVE 5641 S LAFAYETTE AVE 5641 S LAFAYETTE AVE 5631 S LAFAYETTE AVE 5632 S LAFAYETTE AVE 5635 S LAFAYETTE AVE 5637 S PRINCETON AVE 5308 S PRINCETON AVE 5308 S INDIANA AVE 5316 S PRAIRIE AVE 5308 S INDIANA AVE 5316 S PRAIRIE AVE 5308 S INDIANA AVE 5316 S PRAIRIE AVE | Owned by City | RM-5 RM-5 RM-5 RM-5 RM-5 RM-5 RM-5 RM-5 | 3 GRAND BOULEVARD 3 FULLER PARK 4 FULLER PARK 5 FULLER PARK 6 WASHINGTON PARK 7 WASHINGTON PARK 7 WASHINGTON PARK 8 WASHINGTON PARK 9 WASHINGTON PARK 9 WASHINGTON PARK 10 WASHINGTON PARK 11 WASHINGTON PARK 12 WASHINGTON PARK 13 WASHINGTON PARK 14 WASHINGTON PARK 15 WASHINGTON PARK 16 GRAND BOULEVARD 17 GRAND BOULEVARD 18 GRAND BOULEVARD 18 GRAND BOULEVARD 19 ULLER PARK 18 FULLER PARK 18 FULLER PARK 18 FULLER PARK 18 FULLER PARK 18 WASHINGTON PARK 18 WASHINGTON PARK 18 GRAND BOULEVARD 18 FULLER PARK 18 FULLER PARK 18 GRAND BOULEVARD 18 GR | Partially Verified Unverified - Verified - Verified - Unverified - Unv | 4/2/2004 |
| 20-03-316-019-0000 20-03-121-025-0000 20-03-123-010-0000 20-04-206-040-0000 20-04-206-040-0000 20-03-308-011-0000 20-03-318-009-0000 20-03-318-008-0000 20-03-318-008-0000 20-03-418-008-0000 20-03-418-008-0000 20-03-416-013-0000 20-03-419-018-0000 20-03-419-018-0000 20-03-421-016-0000 20-09-202-027-0000 20-16-205-033-0000 20-16-205-033-0000 20-16-206-035-0000 20-16-207-038-0000 20-16-207-038-0000 20-16-207-038-0000 20-16-207-038-0000 20-16-207-038-0000 20-16-207-038-0000 20-16-207-038-0000 20-16-207-038-0000 20-16-207-038-0000 20-16-207-038-0000 20-16-207-038-0000 20-16-207-038-0000 20-16-207-038-0000 20-16-207-038-0000 20-16-207-038-0000 20-16-207-038-0000 20-16-207-038-0000 20-10-116-016-0000 20-10-116-016-0000 20-10-310-035-0000 20-10-310-035-0000 20-10-311-020-0000 20-10-111-007-0000 20-09-416-003-0000 20-10-111-007-0000 20-09-416-009-0000 20-09-416-009-0000 20-09-416-009-0000 20-09-416-009-0000 20-09-416-009-0000 20-09-416-009-0000 20-09-418-009-0000 20-09-418-009-0000 20-09-418-009-0000 20-09-418-009-0000 20-09-418-009-0000 20-09-418-009-0000 20-09-418-009-0000 20-09-418-009-0000 20-09-418-009-0000 20-09-418-009-0000 20-09-418-009-0000 20-09-418-009-0000 20-09-418-009-0000 20-09-418-009-0000 | 4516 S CALUMET AVE 4218 S PRAIRIE AVE 4218 S PRAIRIE AVE 4393 S DEARBORN ST 4215 S PRINCETON AVE 4228 S CALUMET AVE 4241 S MICHIGAN AVE 4228 S CALUMET AVE 4441 S MICHIGAN AVE 4525 S WABASH AVE 621 E 45TH ST 424 E 47TH ST 4108 S CALUMET AVE 4250 S WABASH AVE 5108 S PRINCETON AVE 5310 S LA SALLE ST 424 E 45TH PL 4755 S PRINCETON AVE 5310 S LA SALLE ST 424 E 45TH PL 4755 S PRINCETON AVE 5547 S WENTWORTH AVE 5548 S PERRY AVE 5548 S LAFAVETTE AVE 5647 S WENTWORTH AVE 5548 S LAFAVETTE AVE 5647 S LAFAVETTE AVE 5647 S LAFAVETTE AVE 5647 S LAFAVETTE AVE 5647 S LAFAVETTE AVE 12 E 36TH PL 431 E 44TH ST 4312 S VERNON AVE 17 E 36TH PL 4361 S INDIANA AVE 17 W 43RD PL 4738 S PRINCETON AVE 4957 S PRAIRIE AVE 5145 S PRINCETON AVE 5145 S PRINCETON AVE 5145 S PRINCETON AVE 5308 S SINDIANA AVE 5316 S PRAIRIE AVE 4906 S MICHIGAN AVE 5315 S PRAIRIE AVE 4906 S MICHIGAN AVE 5334 S PRINCETON AVE 5334 S PRAIRIE AVE | Owned by City | RM-5 RM-5 RM-5 RM-5 RM-5 RM-5 RM-5 RM-5 | 3 GRAND BOULEVARD 3 FULLER PARK 4 FULLER PARK 5 ENGLEWOOD 5 WASHINGTON PARK 5 WASHINGTON PARK 6 WASHINGTON PARK 7 WASHINGTON PARK 8 WASHINGTON PARK 9 WASHINGTON PARK 9 WASHINGTON PARK 10 FULLER PARK 10 FULLER PARK 10 FULLER PARK 10 FULLER PARK 10 WASHINGTON PARK 11 WASHINGTON PARK 12 WASHINGTON PARK 13 FULLER PARK 14 FULLER PARK 15 FULLER PARK 15 FULLER PARK 16 FULLER PARK 17 FULLER PARK 17 FULLER PARK 18 | Partially Verified Unverified - Verified - Verified - Verified - Unverified - Unver | 4/2/2004 |
| 20-03-316-019-0000 20-03-121-025-0000 20-03-123-010-0000 20-04-226-040-0000 20-04-226-040-0000 20-03-308-011-0000 20-03-308-011-0000 20-03-318-009-0000 20-03-418-008-0000 20-03-418-008-0000 20-03-418-03-0000 20-03-118-034-0000 20-03-118-034-0000 20-03-118-034-0000 20-03-121-018-0000 20-03-121-018-0000 20-03-202-027-0000 20-16-205-033-0000 20-16-205-033-0000 20-16-207-038-0000 20-16-207-038-0000 20-16-207-038-0000 20-16-207-038-0000 20-16-207-038-0000 20-16-207-038-0000 20-16-207-038-0000 20-16-207-038-0000 20-16-207-038-0000 20-16-207-038-0000 20-16-207-038-0000 20-16-207-038-0000 20-16-207-038-0000 20-16-207-038-0000 20-16-207-038-0000 20-16-207-038-0000 20-03-407-023-0000 20-03-407-023-0000 20-03-407-038-0000 20-03-407-038-0000 20-03-407-038-0000 20-03-407-038-0000 20-03-407-038-0000 20-03-407-038-0000 20-03-407-038-0000 20-03-407-038-0000 20-03-407-038-0000 20-03-407-038-0000 20-03-407-038-0000 20-03-408-0000 20-03-408-0000 20-03-408-0000 20-03-408-0000 20-03-410-038-0000 20-03-410-038-0000 20-03-410-038-0000 20-03-416-049-0000 20-03-218-007-0000 20-03-218-007-0000 20-03-116-049-0000 20-03-116-049-0000 20-03-116-049-0000 20-03-116-049-0000 20-03-110-00000 20-10-310-00000 20-10-310-00000 20-10-310-00000 20-10-310-00000 20-10-310-00000 20-10-310-00000 20-10-310-00000 20-10-310-00000 20-10-310-00000000 20-10-310-000000000000000000000000000000 | 4516 S CALUMET AVE 4218 S PRAIRIE AVE 4218 S PRAIRIE AVE 4393 S DEARBORN ST 4215 S PRINCETON AVE 4228 S CALUMET AVE 4241 S MICHIGAN AVE 4228 S CALUMET AVE 4441 S MICHIGAN AVE 4228 S CALUMET AVE 4441 S MICHIGAN AVE 4251 S WABASH AVE 621 E 45TH ST 424 E 47TH ST 420 S WABASH AVE 5108 S PRINCETON AVE 5310 S LA SALLE ST 424 E 46TH PL 4755 S PRINCETON AVE 5547 S WENTWORTH AVE 5548 S PERRY AVE 5548 S PERRY AVE 5548 S LAFAYETTE AVE 5548 S LAFAYETTE AVE 5631 S LAFAYETTE AVE 5631 S LAFAYETTE AVE 5631 S LAFAYETTE AVE 5657 S LAFAYETTE AVE 5657 S LAFAYETTE AVE 5631 S LAFAYETTE AVE 5632 S LAFAYETTE AVE 5631 S LAFAYETTE AVE 5631 S LAFAYETTE AVE 5632 S LAFAYETTE AVE 5635 S LAFAYETTE AVE 5635 S LAFAYETTE AVE 5637 S LAFAYETTE AVE 5638 S LAFAYETTE AVE 5162 S CALUMET AVE 5173 S PRINCETON AVE 5173 S PRINCETON AVE 5309 S SHIELDS AVE 5308 S INDIANA AVE 5414 S INDIANA AVE 5414 S INDIANA AVE 5414 S INDIANA AVE 5415 S PRAIRIE AVE 5406 S MICHIGAN AVE 5415 S PRAIRIE AVE 5403 S PRINCETON AVE 5415 S PRAIRIE AVE 5416 S PRAIRIE AVE 5416 S PRAIRIE AVE 5416 S PRAIRIE AVE 5417 S SHIELDS AVE 5418 S PRINCETON AVE | Owned by City Ow | RM-5 RM-5 RM-5 RM-5 RM-5 RM-5 PD 1143 RS-3 RM-5 RM-5 RM-5 RM-5 RM-5 RM-5 RM-5 RM-5 | 3 GRAND BOULEVARD 4 GRAND BOULEVARD 5 GRAND BOULEVARD 5 FULLER PARK 5 FULLER PARK 6 ENGLEWOOD 7 WASHINGTON PARK 7 WASHINGTON PARK 8 WASHINGTON PARK 9 WASHINGTON PARK 9 WASHINGTON PARK 10 WASHINGTON PARK 11 FULLER PARK 12 FULLER PARK 13 FULLER PARK 14 FULLER PARK 15 FULLER PARK 15 WASHINGTON PARK 16 WASHINGTON PARK 17 WASHINGTON PARK 18 WASHINGTON PARK 18 WASHINGTON PARK 19 WASHINGTON PARK 19 WASHINGTON PARK 20 WASHINGTON PARK 3 WASHINGTON PARK 3 WASHINGTON PARK 4 GRAND BOULEVARD 5 FULLER PARK 5 FULLER PARK 5 FULLER PARK 6 GRAND BOULEVARD 7 FULLER PARK 7 FULLER PA | Partially Verified Unverified - | 4/2/2004 |
| 20-03-316-019-0000 20-03-121-025-0000 20-03-121-025-0000 20-04-206-040-0000 20-04-226-018-0000 20-03-122-036-0000 20-03-308-011-0000 20-03-318-009-0000 20-03-318-008-0000 20-03-422-018-0000 20-03-422-018-0000 20-03-118-038-0000 20-03-118-038-0000 20-03-118-038-0000 20-03-12-018-0000 20-03-12-018-0000 20-03-202-027-0000 20-16-205-033-0000 20-16-205-033-0000 20-16-205-033-0000 20-16-207-038-0000 20-16-207-038-0000 20-16-207-038-0000 20-16-207-038-0000 20-13-34-303-017-0000 20-03-407-023-0000 21-33-306-016-0000 21-33-306-016-0000 20-03-401-016-0000 20-03-401-016-0000 20-03-401-016-00000 20-03-401-016-00000 20-03-401-016-00000 20-03-401-016-00000 20-03-401-016-00000 20-03-401-016-00000 20-03-401-016-00000 20-03-401-016-00000 20-03-401-010-010-010-010-010-010-010-010-010 | 4516 S CALUMET AVE 4218 S PRAIRIE AVE 4218 S PRAIRIE AVE 4393 S DEARBORN ST 4215 S PRINCETON AVE 4228 S CALUMET AVE 4441 S MICHIGAN AVE 4525 S WABASH AVE 621 E 45TH ST 424 E 47TH ST 426 E 47TH ST 427 E 47TH ST 428 S CALUMET AVE 4550 S WABASH AVE 5108 S PRINCETON AVE 5108 S PRINCETON AVE 5108 S PRINCETON AVE 557 S LAFAVETTE AVE 558 S LAFAVETTE AVE 5613 S LAFAVETTE AVE 5631 S LAFAVETTE AVE 5632 S LAFAVETTE AVE 5632 S LAFAVETTE AVE 5635 S LAFAVETTE AVE 5631 S LAFAVETTE AVE 5632 S LAFAVETTE AVE 5635 S LAFAVETTE AVE 5631 S LAFAVETTE AVE 5632 S CALUMET AVE 5162 S CALUMET AVE 5163 S PRAIRIE AVE 5309 S SHIELDS AVE 5308 S HICLIGAN AVE 5316 S PRAIRIE AVE 4906 S MICHIGAN AVE 5334 S PRINCETON AVE 5333 S PRINCETON AVE 5333 S PRINCETON AVE 5333 S PRAIRIE AVE | Owned by City | RM-5 RM-5 RM-5 RM-5 RM-5 RM-5 RM-5 RM-5 | 3 GRAND BOULEVARD 3 FULLER PARK 4 FULLER PARK 5 FULLER PARK 6 WASHINGTON PARK 7 WASHINGTON PARK 8 WASHINGTON PARK 9 WASHINGTON PARK 9 WASHINGTON PARK 10 WASHINGTON PARK 10 WASHINGTON PARK 10 WASHINGTON PARK 10 WASHINGTON PARK 11 WASHINGTON PARK 12 WASHINGTON PARK 13 WASHINGTON PARK 14 WASHINGTON PARK 15 WASHINGTON PARK 16 GRAND BOULEVARD 17 GRAND BOULEVARD 18 GRAND BOULEVARD 19 WASHINGTON PARK 18 FULLER PARK 18 FULLER PARK 18 FULLER PARK 18 FULLER PARK 19 FULLER PARK 19 FULLER PARK 20 WASHINGTON PARK 3 WASHINGTON PARK 3 WASHINGTON PARK 3 WASHINGTON PARK 4 WASHINGTON PARK 5 FULLER PARK 5 FULLER PARK 6 GRAND BOULEVARD 7 GRAND BOULEVARD | Partially Verified Unverified - Partially Verified - Partially Verified - Verified - Unverified | 4/2/2004 |
| 20-03-316-019-0000 20-03-121-025-0000 20-03-121-025-0000 20-04-206-040-0000 20-04-226-018-0000 20-03-308-011-0000 20-03-318-009-0000 20-03-318-008-0000 20-03-318-008-0000 20-03-418-008-0000 20-03-418-008-0000 20-03-416-013-0000 20-09-419-018-0000 20-09-419-018-0000 20-09-419-018-0000 20-09-202-027-0000 20-16-204-029-0000 20-16-206-055-0000 20-16-206-055-0000 20-16-207-042-0000 20-16-207-042-0000 20-16-207-042-0000 17-34-303-017-0000 20-03-4007-023-0000 17-34-309-049-0000 17-34-309-049-0000 20-10-116-016-0000 20-10-105-050000 20-10-116-016-0000 20-10-116-016-0000 20-10-116-016-0000 20-10-116-016-0000 20-10-116-016-0000 20-10-116-016-0000 20-10-116-016-0000 20-10-116-016-0000 20-10-116-016-0000 20-10-116-016-0000 20-10-116-016-0000 20-10-116-016-0000 20-10-111-007-0000 20-10-110-007-00000 20-10-111-007-00000 20-10-111-007-00000 20-09-211-009-00000 20-09-211-009-00000 20-09-211-009-00000 20-09-211-009-00000 20-09-211-009-00000 20-09-211-009-00000 20-09-211-009-00000 20-09-211-009-00000 20-09-211-009-00000 20-09-211-000000000000000000000000000000 | 4516 S CALUMET AVE 4218 S PRAIRIE AVE 4218 S PRAIRIE AVE 4393 S DEARBORN ST 4215 S PRINCETON AVE 4228 S CALUMET AVE 4241 S MICHIGAN AVE 4228 S CALUMET AVE 4441 S MICHIGAN AVE 4525 S WABASH AVE 621 E 45TH ST 424 E 47TH ST 4108 S CALUMET AVE 4250 S WABASH AVE 5108 S PRINCETON AVE 5310 S LA SALLE ST 424 E 45TH PL 4755 S PRINCETON AVE 5310 S LA SALLE ST 424 E 45TH PL 4755 S PRINCETON AVE 5547 S WENTWORTH AVE 5548 S PERRY AVE 5548 S LAFAVETTE AVE 5647 S WENTWORTH AVE 5548 S LAFAVETTE AVE 5667 S LAFAVETTE AVE 5667 S LAFAVETTE AVE 5675 S LAFAVETTE AVE 1657 S LAFAVETTE AVE 12 E 36TH PL 431 E 44TH ST 431 E 44TH ST 432 S VERNON AVE 17 E 36TH PL 4361 S INDIANA AVE 17 W 43RD PL 4738 S PRINCETON AVE 4957 S PRAIRIE AVE 5309 S SHIELDS AVE 5308 S INDIANA AVE 5145 S PRINCETON AVE 5316 S PRAIRIE AVE 4906 S MICHIGAN AVE 5315 S PRAIRIE AVE 4906 S MICHIGAN AVE 5334 S PRINCETON AVE 5335 S PRAIRIE AVE 5336 S PRAIRIE AVE 5336 S PRAIRIE AVE 5337 S PRAIRIE AVE | Owned by City | RM-5 RM-5 RM-5 RM-5 RM-5 RM-5 RM-5 RM-5 | 3 GRAND BOULEVARD 4 GRAND BOULEVARD 5 FULLER PARK 5 FULLER PARK 6 FOR STAND FOR | Partially Verified Unverified - | 4/2/2004 |
| 20-03-316-019-0000 20-03-121-025-0000 20-03-123-010-0000 20-04-226-040-0000 20-04-226-018-0000 20-03-308-011-0000 20-03-308-011-0000 20-03-318-009-0000 20-03-418-008-0000 20-03-418-008-0000 20-03-418-03-0000 20-03-118-034-0000 20-03-118-034-0000 20-03-118-034-0000 20-03-120-0000 20-03-120-0000 20-03-120-0000 20-03-120-0000 20-03-120-0000 20-03-120-0000 20-03-120-0000 20-03-120-0000 20-03-120-0000 20-03-120-0000 20-03-120-0000 20-03-120-0000 20-03-120-0000 20-03-120-0000 20-03-120-0000 20-03-120-0000 20-03-120-0000 20-03-120-0000 20-03-120-0000 20-03-120-0000 20-03-120-0000 20-03-120-0000 20-03-120-0000 20-03-120-0000 20-03-120-0000 20-03-120-0000 20-03-120-0000 20-03-120-0000 20-03-120-0000 20-03-120-0000 20-03-120-0000 20-03-120-00000 20-03-120-00000 20-03-120-00000 20-03-120-00000 20-03-120-00000 20-03-120-00000 20-03-120-00000 20-03-120-00000 20-03-120-00000 20-03-120-00000 20-03-120-12-00000 20-10-310-00000 20-10-310-00000 20-10-310-00000 20-10-310-00000 20-10-310-00000 20-10-310-00000 20-10-310-00000 20-10-310-00000 20-10-310-00000 20-10-310-00000 20-10-310-00000 20-10-310-00000 20-10-310-00000 20-10-310-00000 20-10-310-00000 20-10-310-00000 20-10-310-00000 20-10-310-00000 20-10-310-00000 20-10-310-00000 20-10-310-00000 20-10-310-00000 20-10-310-00000 20-10-310-00000 20-10-310-00000 20-10-310-00000 20-10-310-00000 20-10-310-00000 20-10-310-00000 20-10-310-000000 20-10-310-00000000 20-10-310-000000000000000000000000000000 | 4516 S CALUMET AVE 4218 S PRAIRIE AVE 4218 S PRAIRIE AVE 4393 S DEARBORN ST 4215 S PRINCETON AVE 4228 S CALUMET AVE 4241 S MICHIGAN AVE 4228 S CALUMET AVE 4441 S MICHIGAN AVE 4525 S WABASH AVE 621 E 45TH ST 424 E 47TH ST 426 E 47TH ST 427 S WABASH AVE 5108 S PRINCETON AVE 5310 S LA SALLE ST 424 E 46TH PL 4755 S PRINCETON AVE 5547 S WENTWORTH AVE 5548 S PERRY AVE 5547 S WATTE AVE 5547 S LAFAYETTE AVE 5647 S LAFAYETTE AVE 5647 S LAFAYETTE AVE 5651 S LAFAYETTE AVE 5651 S LAFAYETTE AVE 5647 S LAFAYETTE AVE 5648 S LAFAYETTE AVE 5649 S LAFAYETTE AVE 5649 S LAFAYETTE AVE 5649 S LAFAYETTE AVE 5647 S LAFAYETTE AVE 5648 S LAFAYETTE AVE 5649 S LAFAYETTE AVE 5649 S PRAINE AVE 5162 S CALUMET AVE 5145 S PRAINE AVE 5345 S PRINCETON AVE 5353 S PRAINE AVE 5345 S PRAINE AVE 5360 S WABASH AVE 5346 S WABASH AVE 5346 S WABASH AVE 5346 S WABASH AVE 5341 S WABASH AVE | Owned by City | RM-5 RM-5 RM-5 RM-5 RM-5 RM-5 RM-5 RM-5 | 3 GRAND BOULEVARD 4 GRAND BOULEVARD 5 GRAND BOULEVARD 5 FULLER PARK 5 FULLER PARK 6 ENGLEWOOD 7 WASHINGTON PARK 7 WASHINGTON PARK 7 WASHINGTON PARK 8 WASHINGTON PARK 9 WASHINGTON PARK 9 WASHINGTON PARK 10 WASHINGTON PARK 11 WASHINGTON PARK 12 WASHINGTON PARK 13 FULLER PARK 14 FULLER PARK 15 FULLER PARK 15 FULLER PARK 16 FULLER PARK 17 FULLER PARK 17 FULLER PARK 18 GRAND BOULEVARD 18 FULLER PARK 19 FULLER PARK 20 WASHINGTON PARK 30 WASHINGTON PARK 31 WASHINGTON PARK 31 WASHINGTON PARK 31 WASHINGTON PARK 32 WASHINGTON PARK 33 WASHINGTON PARK 34 WASHINGTON PARK 35 WASHINGTON PARK 35 WASHINGTON PARK 35 WASHINGTON PARK 35 WASHINGTON PARK 36 WASHINGTON PARK 37 WASHINGTON PARK 38 WASHINGTON PARK 39 WASHINGTON PARK 30 WASHINGTON PARK 30 WASHINGTON PARK 30 WASHINGTON PARK 30 WASHINGTON PARK 31 WASHINGTON PARK 31 WASHINGTON PARK 32 WASHINGTON PARK 33 WASHINGTON PARK 34 WASHINGTON PARK 35 WASHINGTON PARK 34 WASHINGTON PARK 35 WASHINGT | Partially Verified Unverified - Verified - Verified - Verified - Unverified - Unver | 4/2/2004 |
| 20-03-316-019-0000 20-03-121-025-0000 20-03-121-025-0000 20-04-206-040-0000 20-04-206-040-0000 20-03-22-018-0000 20-03-308-011-0000 20-03-318-009-0000 20-03-318-009-0000 20-03-416-013-0000 20-03-116-013-0000 20-03-116-013-0000 20-03-116-013-0000 20-03-12-018-0000 20-03-22-018-0000 20-03-22-018-0000 20-03-22-018-0000 20-03-22-018-0000 20-16-205-033-0000 20-16-205-033-0000 20-16-207-038-0000 20-16-207-038-0000 20-16-207-038-0000 20-16-207-038-0000 20-16-207-038-0000 20-16-207-038-0000 20-16-207-038-0000 20-16-207-038-0000 20-16-207-038-0000 20-16-207-038-0000 20-16-207-038-0000 20-16-207-038-0000 20-16-207-038-0000 20-16-207-038-0000 20-16-207-038-0000 20-16-207-038-0000 20-03-400-025-0000 20-03-400-025-0000 20-03-400-030-0000 20-03-416-030-0000 20-10-310-031-00000 20-10-311-020-0000 20-10-311-020-0000 20-10-311-020-0000 20-10-311-012-00000 20-10-312-012-0000 20-10-312-012-0000 20-10-310-031-00000 20-10-311-031-00000 20-10-311-031-00000 20-10-311-031-00000 20-10-311-031-00000 20-10-310-031-00000 20-10-311-031-00000 20-10-311-031-00000 20-10-310-031-00000 20-10-310-031-00000 20-10-310-031-00000 20-10-310-031-00000 20-10-310-031-00000 20-10-310-031-00000 20-10-310-031-00000 20-10-310-0310-00000 20-10-310-0310-00000 20-10-310-0310-00000 20-10-310-0310-00000 20-10-310-0310-00000 20-10-310-0310-00000 20-10-310-0310-00000 20-10-310-0310-00000 20-10-310-0310-00000 20-10-310-0310-00000 20-10-310-0310-00000 20-10-310-0310-00000 20-10-310-0310-00000 20-10-310-0310-00000 20-10-310-0310-00000 20-10-310-0310-00000 20-10-310-0310-00000 20-10-310-0310-00000 20-10-310-0310-00000 20-10-310-0310-00000 20-10-310-0310-00000 20-10-310-0310-00000 20-10-310-0310-00000 20-10-310-0310-00000 20-10-310-0310-00000 20-10-310-0310-00000 20-10-310-0310-00000 20-10-310-0310-0000000000000000000000000 | 4516 S CALUMET AVE 4218 S PRAIRIE AVE 4218 S PRAIRIE AVE 4393 S DEARBORN ST 4215 S PRINCETON AVE 4228 S CALUMET AVE 4441 S MICHIGAN AVE 4441 S MICHIGAN AVE 4525 S WABASH AVE 621 E 45TH ST 424 E 47TH ST 426 E 47TH ST 427 E 47TH ST 428 S CALUMET AVE 428 S CALUMET AVE 428 S S WABASH AVE 5108 S PRINCETON AVE 5310 S LA SALLE ST 424 E 46TH PL 4755 S PRINCETON AVE 5547 S WENTWORTH AVE 5548 S PERRY AVE 5548 S LAFAYETTE AVE 5647 S WENTWORTH AVE 5548 S LAFAYETTE AVE 5647 S LAFAYETTE AVE 5647 S LAFAYETTE AVE 5631 S LAFAYETTE AVE 5631 S LAFAYETTE AVE 5647 S LAFAYETTE AVE 5631 S LAFAYETTE AVE 5647 S LAFAYETTE AVE 5647 S LAFAYETTE AVE 5648 S LAFAYETTE AVE 5647 S LAFAYETTE AVE 5647 S LAFAYETTE AVE 5648 S LAFAYETTE AVE 5647 S LAFAYETTE AVE 5657 S LAFAYETTE AVE 5658 S LAFAYETTE AVE 5659 S LAFAYETTE AVE 5162 S CALUMET AVE 5108 S PRINCETON AVE 5308 S INDIANA AVE 5316 S PRAIRIE AVE 5316 S PRAIRIE AVE 5334 S PRINCETON AVE 5335 S PRINCETON AVE 5334 S PRINCETON AVE 5335 S PRAIRIE AVE 5336 S WABASH AVE 5316 S WABASH AVE | Owned by City | RM-5 RM-5 RM-5 RM-5 RM-5 RM-5 RM-5 RM-5 | 3 GRAND BOULEVARD 3 FULLER PARK 3 FULLER PARK 3 FULLER PARK 3 WASHINGTON PARK 4 WASHINGTON PARK 5 WASHINGTON PARK 5 WASHINGTON PARK 6 GRAND BOULEVARD 7 GRAND BOULEVARD 8 GRAND BOULEVARD 9 GRAND BOULEVARD 9 GRAND BOULEVARD 1 GRAND BOULEVARD 1 GRAND BOULEVARD 1 GRAND BOULEVARD 2 GRAND BOULEVARD 3 WASHINGTON PARK 4 FULLER PARK 5 FULLER PARK 5 FULLER PARK 6 GRAND BOULEVARD 7 GRAND BOULEVARD 7 GRAND BOULEVARD 8 GRAND BOULEVARD 9 GRAND BOULEVARD 9 GRAND BOULEVARD 1 GRAND BOULEVARD 2 GRAND BOULEVARD 3 FULLER PARK 3 GRAND BOULEVARD 4 GRAND BOULEVARD 5 FULLER PARK 6 GRAND BOULEVARD 7 GRAND BOULEVARD 8 GRAND BOULEVARD 9 GRAND | Partially Verified Unverified - Verified - Verified - Verified - Verified - Unverified - Unverif | 4/2/2004 |
| 20-03-316-019-0000 20-03-121-025-0000 20-03-121-025-0000 20-04-206-040-0000 20-04-222-018-0000 20-03-212-036-0000 20-03-308-011-0000 20-03-318-008-0000 20-03-318-008-0000 20-03-418-008-0000 20-03-418-008-0000 20-03-416-013-0000 20-09-419-018-0000 20-09-419-018-0000 20-09-419-018-0000 20-16-206-035-0000 20-16-206-035-0000 20-16-207-038-0000 20-16-207-038-0000 20-16-207-038-0000 20-16-207-038-0000 20-16-207-038-0000 20-16-207-038-0000 20-16-207-038-0000 20-16-207-038-0000 20-16-207-038-0000 20-16-207-038-0000 20-16-207-038-0000 20-16-207-038-0000 20-16-207-038-0000 20-16-207-038-0000 20-16-207-038-0000 20-16-207-038-0000 20-16-207-038-0000 20-16-207-038-0000 20-16-207-038-0000 20-03-400-035-0000 20-03-400-035-0000 20-09-410-035-0000 20-09-410-035-0000 20-09-416-038-0000 20-09-416-038-0000 20-10-310-031-0000 20-09-211-007-0000 20-09-211-007-0000 20-09-211-007-0000 20-09-211-007-0000 20-09-211-007-0000 20-09-211-00000 20-09-211-00000 20-09-211-000000 20-10-310-031-0000 20-10-310-031-0000 20-10-310-031-0000 20-10-310-031-0000 20-10-310-031-0000 20-10-310-031-0000 20-10-310-031-0000 20-10-310-031-0000 20-10-310-031-0000 20-10-310-031-0000 20-10-310-031-0000 20-10-310-031-0000 20-10-310-031-0000 20-10-310-031-0000 20-10-310-031-0000 20-10-310-031-0000 20-10-310-031-0000 | 4516 S CALUMET AVE 4218 S PRAIRIE AVE 4218 S PRAIRIE AVE 43935 S DEARBORN ST 4215 S PRINCETON AVE 4228 S CALUMET AVE 4241 S MICHIGAN AVE 4228 S CALUMET AVE 4441 S MICHIGAN AVE 4525 S WABASH AVE 621 E 45TH ST 424 E 47TH ST 4108 S CALUMET AVE 4250 S WABASH AVE 5108 S PRINCETON AVE 5108 S PRINCETON AVE 5310 S LA SALLE ST 424 E 45TH PL 4755 S PRINCETON AVE 5545 S PRINCETON AVE 5547 S WENTWORTH AVE 5548 S PERRY AVE 5548 S LAFAYETTE AVE 5546 S LAFAYETTE AVE 5647 S LAFAYETTE AVE 5648 S LAFAYETTE AVE 5647 S LAFAYETTE AVE 5648 S LAFAYETTE AVE 5649 S LAFAYETTE AVE 5649 S LAFAYETTE AVE 5641 S LAFAYETTE AVE 5657 S LAFAYETTE AVE 5647 S LAFAYETTE AVE 5658 S LAFAYETTE AVE 5658 S LAFAYETTE AVE 5659 S LAFAYETTE AVE 5659 S PRINCETON AVE 5162 S CALUMET AVE 5163 S S PRAIRIE AVE 5163 S ALLUMET AVE 5343 S PRAIRIE AVE 5043 S PRINCETON AVE 5343 S PRAIRIE AVE 5043 S PRAIRIE AVE 5045 S WABASH AVE 5341 S WABASH AVE 5342 S INDIANA AVE 5160 S WABASH AVE 5160 S MABASH AVE 5160 S MABASH AVE 5160 S MICHIGAN AVE 5161 S INDIANA AVE | Owned by City Ow | RM-5 RM-5 RM-5 RM-5 RM-5 PD 1143 RS-3 RM-5 RM-5 RM-5 RM-5 RM-5 RM-5 RM-5 RM-5 | 3 GRAND BOULEVARD 4 GRAND BOULEVARD 5 FULLER PARK 4 FULLER PARK 5 FULLER PARK 5 WASHINGTON PARK 6 WASHINGTON PARK 7 WASHINGTON PARK 8 WASHINGTON PARK 9 WASHINGTON PARK 9 WASHINGTON PARK 10 WASHINGTON PARK 11 FULLER PARK 11 FULLER PARK 12 FULLER PARK 13 FULLER PARK 14 FULLER PARK 15 FULLER PARK 15 FULLER PARK 16 FULLER PARK 17 FULLER PARK 18 FULLER PARK 19 FULLER PARK 20 WASHINGTON PARK 3 WASHINGTON PARK | Partially Verified Unverified - | 4/2/2004 |
| 20-03-316-019-0000 20-03-121-025-0000 20-03-121-025-0000 20-04-206-040-0000 20-04-206-040-0000 20-03-22-018-0000 20-03-308-011-0000 20-03-318-009-0000 20-03-318-009-0000 20-03-416-013-0000 20-03-116-013-0000 20-03-116-013-0000 20-03-116-013-0000 20-03-12-018-0000 20-03-22-018-0000 20-03-22-018-0000 20-03-22-018-0000 20-03-22-018-0000 20-16-205-033-0000 20-16-205-033-0000 20-16-207-038-0000 20-16-207-038-0000 20-16-207-038-0000 20-16-207-038-0000 20-16-207-038-0000 20-16-207-038-0000 20-16-207-038-0000 20-16-207-038-0000 20-16-207-038-0000 20-16-207-038-0000 20-16-207-038-0000 20-16-207-038-0000 20-16-207-038-0000 20-16-207-038-0000 20-16-207-038-0000 20-16-207-038-0000 20-03-400-025-0000 20-03-400-025-0000 20-03-400-030-0000 20-03-416-030-0000 20-10-310-031-00000 20-10-311-020-0000 20-10-311-020-0000 20-10-311-020-0000 20-10-311-012-00000 20-10-312-012-0000 20-10-312-012-0000 20-10-310-031-00000 20-10-311-031-00000 20-10-311-031-00000 20-10-311-031-00000 20-10-311-031-00000 20-10-310-031-00000 20-10-311-031-00000 20-10-311-031-00000 20-10-310-031-00000 20-10-310-031-00000 20-10-310-031-00000 20-10-310-031-00000 20-10-310-031-00000 20-10-310-031-00000 20-10-310-031-00000 20-10-310-0310-00000 20-10-310-0310-00000 20-10-310-0310-00000 20-10-310-0310-00000 20-10-310-0310-00000 20-10-310-0310-00000 20-10-310-0310-00000 20-10-310-0310-00000 20-10-310-0310-00000 20-10-310-0310-00000 20-10-310-0310-00000 20-10-310-0310-00000 20-10-310-0310-00000 20-10-310-0310-00000 20-10-310-0310-00000 20-10-310-0310-00000 20-10-310-0310-00000 20-10-310-0310-00000 20-10-310-0310-00000 20-10-310-0310-00000 20-10-310-0310-00000 20-10-310-0310-00000 20-10-310-0310-00000 20-10-310-0310-00000 20-10-310-0310-00000 20-10-310-0310-00000 20-10-310-0310-00000 20-10-310-0310-0000000000000000000000000 | 4516 S CALUMET AVE 4218 S PRAIRIE AVE 4218 S PRAIRIE AVE 4393 S DEARBORN ST 4215 S PRINCETON AVE 4228 S CALUMET AVE 4441 S MICHIGAN AVE 4441 S MICHIGAN AVE 4525 S WABASH AVE 621 E 45TH ST 424 E 47TH ST 426 E 47TH ST 427 E 47TH ST 428 S CALUMET AVE 428 S CALUMET AVE 428 S S WABASH AVE 5108 S PRINCETON AVE 5310 S LA SALLE ST 424 E 46TH PL 4755 S PRINCETON AVE 5547 S WENTWORTH AVE 5548 S PERRY AVE 5548 S LAFAYETTE AVE 5647 S WENTWORTH AVE 5548 S LAFAYETTE AVE 5647 S LAFAYETTE AVE 5647 S LAFAYETTE AVE 5631 S LAFAYETTE AVE 5631 S LAFAYETTE AVE 5647 S LAFAYETTE AVE 5631 S LAFAYETTE AVE 5647 S LAFAYETTE AVE 5647 S LAFAYETTE AVE 5648 S LAFAYETTE AVE 5647 S LAFAYETTE AVE 5647 S LAFAYETTE AVE 5648 S LAFAYETTE AVE 5647 S LAFAYETTE AVE 5657 S LAFAYETTE AVE 5658 S LAFAYETTE AVE 5659 S LAFAYETTE AVE 5162 S CALUMET AVE 5108 S PRINCETON AVE 5308 S INDIANA AVE 5316 S PRAIRIE AVE 5316 S PRAIRIE AVE 5334 S PRINCETON AVE 5335 S PRINCETON AVE 5334 S PRINCETON AVE 5335 S PRAIRIE AVE 5336 S WABASH AVE 5316 S WABASH AVE | Owned by City | RM-5 RM-5 RM-5 RM-5 RM-5 RM-5 RM-5 RM-5 | 3 GRAND BOULEVARD 3 FULLER PARK 3 FULLER PARK 3 FULLER PARK 3 WASHINGTON PARK 4 WASHINGTON PARK 5 WASHINGTON PARK 5 WASHINGTON PARK 6 GRAND BOULEVARD 7 GRAND BOULEVARD 8 GRAND BOULEVARD 9 GRAND BOULEVARD 9 GRAND BOULEVARD 1 GRAND BOULEVARD 1 GRAND BOULEVARD 1 GRAND BOULEVARD 2 GRAND BOULEVARD 3 WASHINGTON PARK 4 FULLER PARK 5 FULLER PARK 5 FULLER PARK 6 GRAND BOULEVARD 7 GRAND BOULEVARD 7 GRAND BOULEVARD 8 GRAND BOULEVARD 9 GRAND BOULEVARD 9 GRAND BOULEVARD 1 GRAND BOULEVARD 2 GRAND BOULEVARD 3 FULLER PARK 3 GRAND BOULEVARD 4 GRAND BOULEVARD 5 FULLER PARK 6 GRAND BOULEVARD 7 GRAND BOULEVARD 8 GRAND BOULEVARD 9 GRAND | Partially Verified Unverified - Verified - Verified - Verified - Verified - Unverified - Unverif | 4/2/2004 |

| 20-03-422-023-0000 | 4644 S VINCENNES AVE | Owned by City | - | RM-5 | 3 GRAND BOULEVARD | Partially Verified | - | - |
|------------------------------------------|------------------------------------------------------------|--------------------------------|--------|-----------------|----------------------------------------|----------------------------------|------------|------------------------------|
| 20-10-312-025-0000 | 5338 S CALUMET AVE | , , | - | RM-5 | 3 WASHINGTON PARK | Verified | | 2/3/1975 - |
| 20-10-121-031-0000 20-04-206-039-0000 | 5036 S PRAIRIE AVE 3936 S DEARBORN ST | Owned by City Owned by City | - | RM-5 PD 1143 | 3 GRAND BOULEVARD 3 GRAND BOULEVARD | Verified Partially Verified | _ | 4/10/1977 - |
| 20-03-116-016-0000 | 4116 S CALUMET AVE | Owned by City | - | RM-5 | 3 GRAND BOULEVARD | Unverified | - | _ |
| 20-03-121-024-0000 | 4216 S PRAIRIE AVE | | - | RM-5 | 3 GRAND BOULEVARD | Unverified | - | - |
| 20-03-316-001-0000 | 4503 S PRAIRIE AVE | Owned by City | - | RM-5 | 3 GRAND BOULEVARD | Unverified | - | = |
| 20-03-322-011-0000 20-04-216-001-0000 | 4635 S PRAIRIE AVE 4005 S DEARBORN ST | Owned by City Owned by City | - Y | RM-5 RT-4 | 3 GRAND BOULEVARD 3 GRAND BOULEVARD | Unverified Partially Verified | 10/11/1890 | - |
| 20-03-400-020-0000 | 447 E 43RD ST | Owned by City | - | B3-3 | 3 GRAND BOULEVARD | Partially Verified | 10/11/1890 | 4/19/1999 - |
| 20-03-116-026-0000 | 4142 S CALUMET AVE | Owned by City | - | RM-5 | 3 GRAND BOULEVARD | Unverified | - | - |
| 20-04-223-047-0000 | 4156 S WENTWORTH AVE | Owned by City | - | RS-3 | 3 FULLER PARK | Partially Verified | - | = |
| 20-03-122-028-0000 20-04-216-002-0000 | 4210 S CALUMET AVE 4007 S DEARBORN ST | Owned by City | - V | RM-5 RT-4 | 3 GRAND BOULEVARD | Unverified | - | - |
| 20-03-423-028-0000 | 514 E 46TH PL | Owned by City Owned by City | Υ - | RM-5 | 3 GRAND BOULEVARD 3 GRAND BOULEVARD | Unverified Verified | - | 11/21/1985 - |
| 20-10-304-002-0000 | 5107 S INDIANA AVE | Owned by City | - | B3-3 | 3 WASHINGTON PARK | Verified | | 8/30/2000 - |
| 20-09-219-024-0000 | 5000 S WELLS ST | Owned by City | - | B1-1 | 3 FULLER PARK | Verified | | 11/1/2000 - |
| 20-10-200-014-0000 | 451 E 47TH ST | | - | B1-5 | 3 GRAND BOULEVARD | Verified | | 10/22/1996 - |
| 20-04-407-044-0000 20-03-101-010-0000 | 4347 S SHIELDS AVE 3921 S WABASH AVE | Owned by City Owned by City | - | RS-3 RM-6 | 3 FULLER PARK 3 GRAND BOULEVARD | Verified Verified | | 11/24/2003 - 12/11/1986 - |
| 20-09-416-068-0000 | 5428 S PRINCETON AVE | Owned by City | _ | RS-3 | 3 FULLER PARK | Partially Verified | | 11/8/1973 - |
| 20-03-408-026-0000 | 540 E 44TH PL | Owned by City | - | RT-4 | 3 GRAND BOULEVARD | Partially Verified | - | - |
| 20-16-202-011-0000 | 5543 S PRINCETON AVE | Owned by City | - | RS-3 | 3 ENGLEWOOD | Verified | | 1/10/2006 - |
| 20-16-206-082-0000 20-16-207-015-0000 | 5648 S LAFAYETTE AVE 5541 S LAFAYETTE AVE | Owned by City Owned by City | - | RS-3 RS-3 | 3 WASHINGTON PARK 3 WASHINGTON PARK | Unverified Unverified | - | |
| 20-03-415-017-0000 | 445 E 45TH PL | Owned by City | _ | RM-5 | 3 GRAND BOULEVARD | Unverified | _ | _ |
| 20-04-406-023-0000 | 4334 S SHIELDS AVE | Owned by City | - | RS-3 | 3 FULLER PARK | Unverified | - | - |
| 20-04-406-047-0000 | 4358 S SHIELDS AVE | Owned by City | - | RS-3 | 3 FULLER PARK | Unverified | - | = |
| 17-34-316-005-0000 | 3729 S INDIANA AVE | Owned by City Owned by City | - | RM-5 | 3 DOUGLAS 3 GRAND BOULEVARD | Unverified | - | = |
| 20-03-104-026-0000 17-34-323-012-0000 | 3910 S CALUMET AVE 3801 S MICHIGAN AVE | Owned by City Owned by City | - | M1-3 C1-3 | 3 DOUGLAS | Unverified Unverified | - | - |
| 17-34-321-023-0000 | 3806 S WABASH AVE | Owned by City | - | RM-5 | 3 DOUGLAS | Verified | | 12/23/1987 - |
| 17-34-323-062-0000 | 3755 S MICHIGAN AVE | Owned by City | - | C1-3 | 3 DOUGLAS | Unverified | - | - |
| 20-03-222-010-0000 | 421 E 42ND PL | Owned by City | - | RM-5 | 3 GRAND BOULEVARD | Unverified | - | - |
| 17-34-306-029-0000 17-34-306-031-0000 | 3644 S WABASH AVE 3650 S WABASH AVE | Owned by City Owned by City | - | RM-5 RM-5 | 3 DOUGLAS 3 DOUGLAS | Unverified Unverified | - | = |
| 20-03-409-002-0000 | 513 E 44TH PL | Owned by City | - | RM-5 | 3 GRAND BOULEVARD | Unverified | - | - |
| 17-34-307-007-0000 | 67 E 36TH PL | Owned by City | - | C1-3 | 3 DOUGLAS | Unverified | - | - |
| 17-34-308-013-0000 | 3669 S MICHIGAN AVE | | - | C1-3 | 3 DOUGLAS | Unverified | - | = |
| 20-09-201-033-0000 20-09-201-047-0000 | 4801 S SHIELDS AVE | Owned by City | - | RS-3 | 3 FULLER PARK | Unverified | - | - |
| 20-10-202-009-0000 | 4730 S PRINCETON AVE 4739 S FORRESTVILLE AVE | Owned by City Owned by City | - | RS-3 RM-5 | 3 FULLER PARK 3 GRAND BOULEVARD | Unverified Unverified | - | - |
| 20-10-114-010-0000 | 4937 S MICHIGAN AVE | | - | RM-5 | 3 GRAND BOULEVARD | Unverified | - | = |
| 20-10-121-008-0000 | 215 E 50TH ST | Owned by City | - | RM-5 | 3 GRAND BOULEVARD | Unverified | - | - |
| 20-10-123-003-0000 | 5009 S CALUMET AVE | | - | RM-5 | 3 GRAND BOULEVARD | Unverified | - | - |
| 20-10-103-029-0000 20-10-305-059-0000 | 4752 S PRAIRIE AVE 5216 S CALUMET AVE | Owned by City Owned by City | - | RM-5 RM-5 | 3 GRAND BOULEVARD 3 WASHINGTON PARK | Unverified Unverified | - | - |
| 20-09-416-014-0000 | 5343 S SHIELDS AVE | Owned by City | - | RS-3 | 3 FULLER PARK | Unverified | - | - |
| 20-10-310-004-0000 | 5319 S MICHIGAN AVE | Owned by City | - | RM-5 | 3 WASHINGTON PARK | Unverified | - | - |
| 20-09-218-025-0000 | 5012 S PRINCETON AVE | Owned by City | - | RS-3 | 3 FULLER PARK | Unverified | - | = |
| 20-10-208-015-0000 20-10-300-053-0000 | 429 E 48TH PL 5152 S WABASH AVE | Owned by City Owned by City | - | RM-5 RT-4 | 3 GRAND BOULEVARD 3 WASHINGTON PARK | Unverified Unverified | - | - |
| 20-10-312-018-0000 | 5300 S CALUMET AVE | Owned by City | - | RM-5 | 3 WASHINGTON PARK | Unverified | - | - |
| 20-10-301-064-0000 | 5119 S WABASH AVE | Owned by City | - | RT-4 | 3 WASHINGTON PARK | Unverified | - | - |
| 20-10-302-031-0000 | 5160 S INDIANA AVE | Owned by City | - | RM-5 | 3 WASHINGTON PARK | Unverified | - | - |
| 20-10-313-001-0000 | 5305 S CALUMET AVE | Owned by City | - | RM-5 | 3 WASHINGTON PARK 3 WASHINGTON PARK | Unverified | - | - |
| 20-09-422-093-0000 20-10-304-036-0000 | 5407 S FEDERAL ST 5160 S PRAIRIE AVE | Owned by City Owned by City | - | RS-3 RM-5 | 3 WASHINGTON PARK | Unverified Unverified | - | - |
| 20-10-305-010-0000 | 5151 S PRAIRIE AVE | Owned by City | - | RM-5 | 3 WASHINGTON PARK | Unverified | - | = |
| 20-10-305-012-0000 | 5155 S PRAIRIE AVE | Owned by City | - | RM-5 | 3 WASHINGTON PARK | Unverified | - | - |
| 20-03-316-031-0000 | 4523 S PRAIRIE AVE | Owned by City | - | RM-5 | 3 GRAND BOULEVARD | Verified | | 4/22/1969 - |
| 20-03-316-023-0000 20-03-317-007-0000 | 4534 S CALUMET AVE 4523 S CALUMET AVE | Owned by City Owned by City | - | RM-5 RM-5 | 3 GRAND BOULEVARD 3 GRAND BOULEVARD | Unverified Unverified | - | |
| 20-03-320-020-0000 | 4626 S INDIANA AVE | Owned by City | _ | RM-5 | 3 GRAND BOULEVARD | Unverified | - | - |
| 20-03-110-017-0000 | 4012 S CALUMET AVE | Owned by City | - | RM-5 | 3 GRAND BOULEVARD | Unverified | - | - |
| 20-03-111-010-0000 | 4045 S CALUMET AVE | Owned by City | - | RM-5 | 3 GRAND BOULEVARD | Unverified | - | - |
| 20-04-415-015-0000 | 4465 S SHIELDS AVE | Owned by City | - | RS-3 | 3 FULLER PARK | Verified | | 7/10/1974 - |
| 20-03-315-017-0000 20-03-121-035-0000 | 4549 S INDIANA AVE 4248 S PRAIRIE AVE | Owned by City Owned by City | - | RM-5 RM-5 | 3 GRAND BOULEVARD 3 GRAND BOULEVARD | Unverified Unverified | - | - |
| 20-03-123-009-0000 | 4223 S CALUMET AVE | Owned by City | - | RM-5 | 3 GRAND BOULEVARD | Unverified | - | = |
| 20-03-314-017-0000 | 4500 S INDIANA AVE | Owned by City | - | RM-5 | 3 GRAND BOULEVARD | Unverified | - | - |
| 20-03-304-013-0000 | 4329 S PRAIRIE AVE | Owned by City | - | RM-5 | 3 GRAND BOULEVARD | Unverified | - | - |
| 20-03-120-014-0000 20-03-422-007-0000 | 4200 S INDIANA AVE 429 E 46TH PL | Owned by City Owned by City | - | RM-6 RM-5 | 3 GRAND BOULEVARD 3 GRAND BOULEVARD | Unverified Unverified | - | - |
| 20-03-422-017-0000 | 420 E 47TH ST | Owned by City | _ | B3-3 | 3 GRAND BOULEVARD | Unverified | - | - |
| 20-03-118-005-0000 | 4229 S STATE ST | Owned by City | - | M1-2 | 3 GRAND BOULEVARD | Unverified | - | - |
| 20-03-422-030-0000 | 4652 S VINCENNES AVE | Owned by City | - | C2-1 | 3 GRAND BOULEVARD | Partially Verified | - | - |
| 20-09-219-049-0000 | 236 W 51ST ST | Owned by City | - | B1-1 | 3 FULLER PARK | Verified | | 9/27/2002 - |
| 20-03-401-018-0000 20-03-101-005-0000 | 4341 S VINCENNES AVE 3950 S MICHIGAN AVE | Owned by City Owned by City | - | RM-5 M1-3 | 3 GRAND BOULEVARD 3 GRAND BOULEVARD | Verified Verified | | 11/2/1999 - 1/14/1988 - |
| 20-03-113-004-0000 | 4111 S WABASH AVE | Owned by City | - | RM-5 | 3 GRAND BOULEVARD | Partially Verified | - | - |
| 20-10-311-003-0000 | 215 E 53RD ST | Owned by City | - | RM-5 | 3 WASHINGTON PARK | Verified | | 4/11/1995 - |
| 20-10-110-027-0000 | 4848 S CALUMET AVE | Owned by City | - | RM-5 | 3 GRAND BOULEVARD | Verified | | 9/22/1980 - |
| 20-10-301-061-0000 20-09-211-034-0000 | 5145 S WABASH AVE 4910 S PRINCETON AVE | Owned by City Owned by City | - | RT-4 RS-3 | 3 WASHINGTON PARK 3 FULLER PARK | Verified Verified | | 8/30/2000 - 1/31/2005 - |
| 20-16-204-031-0000 | 5651 S WENTWORTH AVE | Owned by City | _ | B3-1 | 3 ENGLEWOOD | Unverified | - | 1/31/2003 - |
| 20-16-206-056-0000 | 5530 S LAFAYETTE AVE | Owned by City | - | RS-3 | 3 WASHINGTON PARK | Unverified | = | = |
| 20-04-406-029-0000 | 4350 S SHIELDS AVE | Owned by City | - | RS-3 | 3 FULLER PARK | Unverified | - | - |
| 20-03-104-034-0000 | 311 E PERSHING RD | Owned by City | - | B3-3 | 3 GRAND BOULEVARD | Unverified | - | - |
| 20-03-222-011-0000 20-03-222-021-0000 | 423 E 42ND PL 447 E 42ND PL | Owned by City Owned by City | - | RM-5 RM-5 | 3 GRAND BOULEVARD 3 GRAND BOULEVARD | Unverified Unverified | - | - |
| 17-34-306-032-0000 | 3652 S WABASH AVE | Owned by City | - | RM-5 | 3 DOUGLAS | Unverified | - | - |
| 17-34-306-048-0000 | 14 E 37TH ST | Owned by City | - | C2-3 | 3 DOUGLAS | Unverified | - | - |
| 17-34-309-011-0000 | 3519 S INDIANA AVE | Owned by City | - | C1-3 | 3 DOUGLAS | Unverified | - | - |
| 20-03-414-031-0000 20-10-123-020-0000 | 4512 S VINCENNES AVE 5022 S DR MARTIN LUTHER KING JR DR | Owned by City Owned by City | - | RM-5 B3-3 | 3 GRAND BOULEVARD 3 GRAND BOULEVARD | Unverified Unverified | = | = |
| 20-10-123-020-0000 | 4727 S FORRESTVILLE AVE | Owned by City Owned by City | - | B3-3 RM-5 | 3 GRAND BOULEVARD | Unverified | _ | - |
| 20-09-201-007-0000 | 309 W 47TH ST | Owned by City | - | C1-2 | 3 FULLER PARK | Partially Verified | - | - |
| 20-10-117-010-0000 | 4937 S CALUMET AVE | Owned by City | - | RM-5 | 3 GRAND BOULEVARD | Unverified | - | - |
| 20-10-122-006-0000 | 5031 S PRAIRIE AVE | Owned by City | - | RM-5 | 3 GRAND BOULEVARD | Unverified | - | - |
| 20-09-400-006-0000 | 313 W 51ST ST | Owned by City | | RS-3 | 3 FULLER PARK | Unverified | | - |
| | | | | | | | | |

| 20-10-307-012-0000 | 5345 S STATE ST | Owned by City | - | M1-2 | 3 WASHINGTON PARK | Unverified | |
|------------------------------------------|------------------------------------------------------------|--------------------------------|---|----------------|----------------------------------------|------------------------------------------|----------------------------|
| 20-09-414-048-0000 | 346 W 54TH PL | Owned by City | - | RS-3 | 3 FULLER PARK | Unverified | - |
| 20-09-416-006-0000 | 5319 S SHIELDS AVE | Owned by City | - | RS-3 | 3 FULLER PARK | Unverified | - |
| 20-09-416-018-0000 20-09-416-046-0000 | 5355 S SHIELDS AVE 5324 S PRINCETON AVE | Owned by City Owned by City | - | RS-3 RS-3 | 3 FULLER PARK 3 FULLER PARK | Unverified Unverified | |
| 20-09-211-003-0000 | 321 W 48TH PL | Owned by City | - | RS-3 | 3 FULLER PARK | Unverified | _ |
| 20-10-310-051-0000 | 5420 S INDIANA AVE | Owned by City | - | RM-5 | 3 WASHINGTON PARK | Unverified | - |
| 20-10-109-021-0000 | 4826 S PRAIRIE AVE | Owned by City | - | RM-5 | 3 GRAND BOULEVARD | Unverified | - |
| 20-09-417-040-0000 | 5306 S WELLS ST | Owned by City | - | RS-3 | 3 FULLER PARK | Unverified | - |
| 20-10-312-009-0000 20-10-312-019-0000 | 5329 S PRAIRIE AVE 5312 S CALUMET AVE | Owned by City Owned by City | - | RM-5 RM-5 | 3 WASHINGTON PARK 3 WASHINGTON PARK | Unverified Unverified | - |
| 20-10-302-003-0000 | 5121 S MICHIGAN AVE | Owned by City | - | RM-5 | 3 WASHINGTON PARK | Unverified | - |
| 20-15-103-015-0000 | 224 E 55TH PL | Owned by City | - | B1-2 | 3 WASHINGTON PARK | Unverified | - |
| 20-10-100-027-0000 | 4722 S WABASH AVE | Owned by City | - | RT-4 | 3 GRAND BOULEVARD | Unverified | - |
| 20-10-101-005-0000 | 4715 S WABASH AVE | Owned by City | - | B3-2 | 3 GRAND BOULEVARD | Unverified | - |
| 20-10-314-005-0000 | 5417 S INDIANA AVE 5109 S INDIANA AVE | Owned by City Owned by City | - | RM-5 RM-5 | 3 WASHINGTON PARK 3 WASHINGTON PARK | Unverified Unverified | |
| 20-10-304-048-0000 | 5240 S PRAIRIE AVE | Owned by City | _ | RM-5 | 3 WASHINGTON PARK | Unverified | - |
| 20-10-305-011-0000 | 5153 S PRAIRIE AVE | Owned by City | - | RM-5 | 3 WASHINGTON PARK | Unverified | - |
| 20-10-305-013-0000 | 5157 S PRAIRIE AVE | Owned by City | - | RM-5 | 3 WASHINGTON PARK | Unverified | - |
| 20-10-312-026-0000 | 5342 S CALUMET AVE | Owned by City | - | RM-5 | 3 WASHINGTON PARK | Verified | 8/3/1977 - |
| 20-03-209-059-0000 20-03-122-018-0000 | 4016 S VINCENNES AVE 4237 S PRAIRIE AVE | Owned by City Owned by City | - | RT-4 RM-5 | 3 GRAND BOULEVARD 3 GRAND BOULEVARD | Unverified Unverified | - |
| 20-03-122-018-0000 | 4627 S PRAIRIE AVE | Owned by City | - | RM-5 | 3 GRAND BOULEVARD | Unverified | |
| 20-03-322-014-0000 | 4647 S PRAIRIE AVE | Owned by City | - | RM-5 | 3 GRAND BOULEVARD | Unverified | - |
| 20-03-322-017-0000 | 4600 S CALUMET AVE | Owned by City | - | RM-5 | 3 GRAND BOULEVARD | Unverified | - |
| 20-03-116-015-0000 | 4114 S CALUMET AVE | Owned by City | - | RM-5 | 3 GRAND BOULEVARD | Unverified | - |
| 20-03-306-002-0000 | 4405 S STATE ST | Owned by City | - | C1-2 RM-5 | 3 GRAND BOULEVARD 3 GRAND BOULEVARD | Unverified | - |
| 20-03-304-021-0000 20-03-304-022-0000 | 4351 S PRAIRIE AVE 4353 S PRAIRIE AVE | Owned by City Owned by City | - | RM-5 | 3 GRAND BOULEVARD | Unverified Unverified | |
| 20-03-110-012-0000 | 5047 S PRAIRIE AVE | Owned by City | - | B3-3 | 3 GRAND BOULEVARD | Verified | 11/8/1971 - |
| 20-10-301-043-0000 | 5144 S MICHIGAN AVE | Owned by City | - | RM-5 | 3 WASHINGTON PARK | Verified | 1/19/1995 - |
| 20-04-206-041-0000 | 3947 S DEARBORN ST | Owned by City | - | PD 1143 | 3 GRAND BOULEVARD | Partially Verified | - |
| 20-04-417-021-0000 | 4442 S WENTWORTH AVE | Owned by City | - | B3-1 | 3 FULLER PARK | Verified | 12/18/1997 - |
| 20-09-219-031-0000 20-03-409-025-0000 | 5018 S WELLS ST 4444 S ST LAWRENCE AVE | Owned by City Owned by City | - | B1-1 RT-4 | 3 FULLER PARK 3 GRAND BOULEVARD | Verified Verified | 1/25/2005 - 4/21/1975 - |
| 20-03-423-021-0000 | 539 E 46TH ST | Owned by City | - | RT-4 | 3 GRAND BOULEVARD | Verified | 2/3/1975 - |
| 20-03-501-013-6003 | 201 E 40TH ST | Owned by City | - | RM-5 | 3 GRAND BOULEVARD | Verified | 9/3/1986 - |
| 20-16-202-039-0000 | 5655 S PRINCETON AVE | Owned by City | - | RS-3 | 3 ENGLEWOOD | Unverified | |
| 20-16-204-051-0000 | 5624 S LA SALLE ST | Owned by City | - | RS-3 | 3 ENGLEWOOD | Unverified | - |
| 20-16-204-052-0000 | 5626 S LA SALLE ST | Owned by City | - | RS-3 | 3 ENGLEWOOD | Unverified | - |
| 20-16-205-040-0000 17-22-105-018-0000 | 5614 S PERRY AVE 1349 S MICHIGAN AVE | Owned by City Owned by City | - | RS-3 PD 499 | 3 WASHINGTON PARK 3 NEAR SOUTH SIDE | Unverified Unverified | - |
| 20-16-207-022-0000 | 5607 S LAFAYETTE AVE | Owned by City | - | RS-3 | 3 WASHINGTON PARK | Unverified | |
| 20-03-415-014-0000 | 437 E 45TH PL | Owned by City | - | RM-5 | 3 GRAND BOULEVARD | Unverified | - |
| 20-03-107-022-0000 | 4009 S WABASH AVE | Owned by City | - | M1-3 | 3 GRAND BOULEVARD | Unverified | - |
| 17-34-323-013-0000 | 3803 S MICHIGAN AVE | Owned by City | - | C1-3 | 3 DOUGLAS | Unverified | - |
| 17-34-303-016-0000 20-03-407-035-0000 | 10 E 36TH PL 4426 S VINCENNES AVE | Owned by City Owned by City | - | C1-3 RM-5 | 3 DOUGLAS 3 GRAND BOULEVARD | Unverified Unverified | - |
| 17-34-306-021-0000 | 27 E 36TH PL | Owned by City | - | RM-5 | 3 DOUGLAS | Unverified | |
| 17-34-306-023-0000 | 31 E 36TH PL | Owned by City | - | RM-5 | 3 DOUGLAS | Unverified | _ |
| 17-34-306-040-0000 | 3668 S WABASH AVE | Owned by City | - | RM-5 | 3 DOUGLAS | Unverified | - |
| 20-03-401-037-0000 | 4338 S FORRESTVILLE AVE | Owned by City | - | RT-4 | 3 GRAND BOULEVARD | Unverified | - |
| 20-09-201-026-0000 | 4753 S SHIELDS AVE | Owned by City | - | RS-3 | 3 FULLER PARK | Unverified | - |
| 20-09-201-029-0000 20-09-201-049-0000 | 4759 S SHIELDS AVE 4736 S PRINCETON AVE | Owned by City Owned by City | - | RS-3 RS-3 | 3 FULLER PARK 3 FULLER PARK | Unverified Unverified | - |
| 20-10-202-017-0000 | 4726 S ST LAWRENCE AVE | Owned by City | - | RM-5 | 3 GRAND BOULEVARD | Unverified | |
| 20-10-115-004-0000 | 4930 S PRAIRIE AVE | Owned by City | - | RM-5 | 3 GRAND BOULEVARD | Unverified | - |
| 20-10-104-013-0000 | 4757 S PRAIRIE AVE | Owned by City | - | RM-5 | 3 GRAND BOULEVARD | Unverified | - |
| 20-10-104-022-0000 | 4730 S CALUMET AVE | Owned by City | - | RM-5 | 3 GRAND BOULEVARD | Unverified | - |
| 20-10-306-024-0000 20-10-307-023-0000 | 5217 S CALUMET AVE 5326 S WABASH AVE | Owned by City Owned by City | - | RM-5 RT-4 | 3 WASHINGTON PARK 3 WASHINGTON PARK | Unverified Unverified | - |
| 20-09-414-049-0000 | 346 W 54TH PL | Owned by City | - | RS-3 | 3 FULLER PARK | Unverified | |
| 20-09-416-047-0000 | 5328 S PRINCETON AVE | Owned by City | - | RS-3 | 3 FULLER PARK | Unverified | _ |
| 20-10-311-007-0000 | 5323 S INDIANA AVE | Owned by City | - | RM-5 | 3 WASHINGTON PARK | Unverified | - |
| 20-10-311-021-0000 | 5318 S PRAIRIE AVE | Owned by City | - | RM-5 | 3 WASHINGTON PARK | Unverified | |
| 20-10-113-014-0000 20-09-218-036-0000 | 4937 S WABASH AVE 5040 S PRINCETON AVE | Owned by City | - | RT-4 RS-3 | 3 GRAND BOULEVARD 3 FULLER PARK | Unverified Unverified | - |
| 20-09-219-002-0000 | 5005 S PRINCETON AVE | Owned by City Owned by City | - | RS-3 | 3 FULLER PARK | Unverified | |
| 20-09-219-011-0000 | 5025 S PRINCETON AVE | Owned by City | - | RS-3 | 3 FULLER PARK | Unverified | _ |
| 20-10-301-015-0000 | 5155 S WABASH AVE | Owned by City | - | RT-4 | 3 WASHINGTON PARK | Unverified | - |
| 20-10-313-005-0000 | 5327 S CALUMET AVE | Owned by City | - | RM-5 | 3 WASHINGTON PARK | Unverified | - |
| 20-09-422-063-0000 20-09-422-075-0000 | 5410 S DEARBORN ST | Owned by City | - | RS-3 RS-3 | 3 WASHINGTON PARK | Unverified | - |
| 20-10-314-002-0000 | 5440 S DEARBORN ST 215 E 54TH ST | Owned by City Owned by City | - | RS-3 RM-5 | 3 WASHINGTON PARK 3 WASHINGTON PARK | Unverified Unverified | |
| 20-10-119-008-0000 | 5019 S WABASH AVE | Owned by City | - | RT-4 | 3 GRAND BOULEVARD | Partially Verified | - |
| 20-03-418-044-0000 | 620 E 46TH ST | Owned by City | - | RT-4 | 3 GRAND BOULEVARD | Partially Verified | |
| 20-03-122-034-0000 | 4224 S CALUMET AVE | Owned by City | - | RM-5 | 3 GRAND BOULEVARD | Partially Verified | - |
| 20-10-314-017-0000 | 5414 S PRAIRIE AVE | Owned by City | - | RM-5 | 3 WASHINGTON PARK | Partially Verified | - |
| 20-09-410-014-0000 20-10-104-023-0000 | 5231 S PRINCETON AVE 4732 S CALUMET AVE | Owned by City Owned by City | - | RS-3 RM-5 | 3 FULLER PARK 3 GRAND BOULEVARD | Unverified Partially Verified | - |
| 20-10-104-023-0000 | 5030 S CALUMET AVE | Owned by City | - | RM-5 | 3 GRAND BOULEVARD | Partially Verified | |
| 20-03-106-034-0000 | 4033 S STATE ST | Owned by City | - | M1-2 | 3 GRAND BOULEVARD | Unverified | _ |
| 20-10-314-015-0000 | 5408 S PRAIRIE AVE | Owned by City | - | RM-5 | 3 WASHINGTON PARK | Partially Verified | - |
| 17-34-318-007-0000 | 3719 S GILES AVE | Owned by City | - | RM-5 | 3 DOUGLAS | Partially Verified | - |
| 20-03-200-006-0000 20-16-206-081-0000 | 3921 S DR MARTIN LUTHER KING JR DR 5642 S LAFAYETTE AVE | Owned by City Owned by City | - | RM-5 RS-3 | 3 GRAND BOULEVARD 3 WASHINGTON PARK | Partially Verified Unverified | |
| 17-34-313-009-0000 | 3708 S WABASH AVE | Owned by City | _ | RM-5 | 3 DOUGLAS | Partially Verified | |
| 20-10-311-019-0000 | 5310 S PRAIRIE AVE | Owned by City | - | RM-5 | 3 WASHINGTON PARK | Partially Verified | - |
| 20-03-401-036-0000 | 4336 S FORRESTVILLE AVE | Owned by City | - | RT-4 | 3 GRAND BOULEVARD | Partially Verified | - |
| 20-10-305-046-0000 | 5246 S CALUMET AVE | Owned by City | - | RM-5 | 3 WASHINGTON PARK | Partially Verified | - |
| 20-16-205-015-0000 | 5631 S LA SALLE ST | Owned by City | - | M1-1 RM-5 | 3 ENGLEWOOD 3 GRAND BOLLEVARD | Unverified Partially Verified | - |
| 20-03-222-020-0000 20-03-109-041-0000 | 445 E 42ND PL 4052 S PRAIRIE AVE | Owned by City Owned by City | - | RM-5 RM-5 | 3 GRAND BOULEVARD 3 GRAND BOULEVARD | Partially Verified Partially Verified | |
| 20-03-302-020-0000 | 4344 S INDIANA AVE | Owned by City | - | RM-5 | 3 GRAND BOULEVARD | Unverified | - |
| 20-09-310-002-0000 | 5203 S UNION AVE | Owned by City | - | RS-3 | 3 NEW CITY | Unverified | - |
| 20-09-302-014-0000 | 5135 S UNION AVE | Owned by City | - | RS-3 | 3 NEW CITY | Partially Verified | - |
| 20-16-205-047-0000 | 5632 S PERRY AVE | Owned by City | - | RS-3 B3-3 | 3 WASHINGTON PARK | Partially Verified | - |
| 20-03-303-027-0000 20-09-212-033-0000 | 221 E 43RD ST 4955 S PRINCETON AVE | Owned by City Owned by City | - | B3-3 RS-3 | 3 GRAND BOULEVARD 3 FULLER PARK | Unverified Unverified | |
| 20-03-106-016-0000 | 4008 S WABASH AVE | Owned by City | - | RM-5 | 3 GRAND BOULEVARD | Partially Verified | - |
| | | | | | | | |
| | | | | | | | |

| 20-04-222-069-0000 | 4248 S WELLS ST | Owned by City - | RS-3 | 3 FULLER PARK | Unverified - | - |
|----------------------------------------------------------------|---------------------------------------------------------------------------------------------------|-------------------------------------------------------|----------------------|---------------------------------------------------|--------------------------------------------------------------------------------------------------------------------------------------------------------------------------------------------------------------------------------------------------------------------------------------------------------------------------------------------------------------------------------------------------------------------------------------------------------------------------------------------------------------------------------------------------------------------------------------------------------------------------------------------------------------------------------------------------------------------------------------------------------------------------------------------------------------------------------------------------------------------------------------------------------------------------------------------------------------------------------------------------------------------------------------------------------------------------------------------------------------------------------------------------------------------------------------------------------------------------------------------------------------------------------------------------------------------------------------------------------------------------------------------------------------------------------------------------------------------------------------------------------------------------------------------------------------------------------------------------------------------------------------------------------------------------------------------------------------------------------------------------------------------------------------------------------------------------------------------------------------------------------------------------------------------------------------------------------------------------------------------------------------------------------------------------------------------------------------------------------------------------------|-------------|
| 20-16-206-073-0000 | 5620 S LAFAYETTE AVE | Owned by City - | RS-3 | 3 WASHINGTON PARK | Partially Verified - | - |
| 17-34-300-037-0000 | 3518 S WABASH AVE | Owned by City - | B3-3 | 3 DOUGLAS | Unverified - | - |
| 20-03-108-012-0000 | 4049 S MICHIGAN AVE | Owned by City - | RM-5 | 3 GRAND BOULEVARD | Unverified - | - |
| 20-10-312-014-0000 | 5345 S PRAIRIE AVE | Owned by City - | RM-5 | 3 WASHINGTON PARK | Partially Verified - | _ |
| 20-10-305-030-0000 | 5243 S PRAIRIE AVE | Owned by City - | RM-5 | 3 WASHINGTON PARK | Partially Verified - | |
| | | | | | | |
| 20-03-122-042-0000 | 4242 S CALUMET AVE | Owned by City - | RM-5 | 3 GRAND BOULEVARD | Partially Verified - | - |
| 20-15-104-011-0000 | 347 E GARFIELD BLVD | Owned by City - | B1-2 | 3 WASHINGTON PARK | Partially Verified - | - |
| 20-03-310-017-0000 | 4453 S PRAIRIE AVE | Owned by City - | RM-5 | 3 GRAND BOULEVARD | Partially Verified - | - |
| 20-03-304-025-0000 | 4310 S CALUMET AVE | Owned by City - | RM-5 | 3 GRAND BOULEVARD | Partially Verified - | - |
| 20-03-418-011-0000 | 629 E 45TH ST | Owned by City - | RT-4 | 3 GRAND BOULEVARD | Partially Verified - | - |
| 20-09-416-028-0000 | 5421 S SHIELDS AVE | Owned by City - | RS-3 | 3 FULLER PARK | Unverified - | - |
| 20-03-104-029-0000 | 3916 S CALUMET AVE | Owned by City - | M1-3 | 3 GRAND BOULEVARD | Unverified - | - |
| 20-09-318-026-0000 | 5304 S LOWE AVE | Owned by City - | RS-3 | 3 NEW CITY | Unverified - | _ |
| 20-10-100-037-0000 | 4724 S WABASH AVE | Owned by City - | RT-4 | 3 GRAND BOULEVARD | Partially Verified - | _ |
| 20-10-123-011-0000 | 5027 S CALUMET AVE | | RM-5 | 3 GRAND BOULEVARD | Partially Verified - | |
| | | Owned by City - | | 3 FULLER PARK | | - |
| 20-04-222-051-0000 | 4217 S PRINCETON AVE | Owned by City - | RS-3 | | Partially Verified - | - |
| 20-10-110-026-0000 | 4846 S CALUMET AVE | Owned by City - | RM-5 | 3 GRAND BOULEVARD | Partially Verified - | - |
| 20-09-417-015-0000 | 5339 S PRINCETON AVE | Owned by City - | RS-3 | 3 FULLER PARK | Partially Verified - | - |
| 20-16-205-013-0000 | 5607 S LA SALLE ST | Owned by City - | RS-3 | 3 ENGLEWOOD | Partially Verified - | - |
| 20-10-123-005-0000 | 5015 S CALUMET AVE | Owned by City - | RM-5 | 3 GRAND BOULEVARD | Partially Verified - | - |
| 17-27-108-002-0000 | 2313 S STATE ST | Owned by City - | DX-3 | 3 NEAR SOUTH SIDE | Partially Verified - | - |
| 20-16-206-053-0000 | 5524 S LAFAYETTE AVE | Owned by City - | RS-3 | 3 WASHINGTON PARK | Partially Verified - | - |
| 20-10-310-027-0000 | 5433 S MICHIGAN AVE | Owned by City - | RM-5 | 3 WASHINGTON PARK | Partially Verified - | _ |
| | | | RS-3 | | Unverified - | |
| 20-09-410-005-0000 | 5211 S PRINCETON AVE | Owned by City - | | 3 FULLER PARK | | - |
| 20-10-116-021-0000 | 4926 S CALUMET AVE | Owned by City - | POS-2 | 3 GRAND BOULEVARD | Partially Verified - | - |
| 20-09-410-020-0000 | 5247 S PRINCETON AVE | Owned by City - | RS-3 | 3 FULLER PARK | Unverified - | - |
| 20-04-223-027-0000 | 4232 S WELLS ST | Owned by City - | RS-3 | 3 FULLER PARK | Partially Verified - | - |
| 20-16-205-042-0000 | 5620 S PERRY AVE | Owned by City - | RS-3 | 3 WASHINGTON PARK | Partially Verified - | - |
| 20-03-310-018-0000 | 4457 S PRAIRIE AVE | Owned by City - | RM-5 | 3 GRAND BOULEVARD | Partially Verified - | - |
| 20-09-409-008-0000 | 320 W 53RD ST | Owned by City - | RS-3 | 3 FULLER PARK | Partially Verified - | _ |
| 20-16-205-014-0000 | 5619 S LA SALLE ST | Owned by City - | M1-1 | 3 ENGLEWOOD | Unverified - | _ |
| | | | | | | |
| 20-10-310-033-0000 | 5314 S INDIANA AVE | Owned by City - | RM-5 | 3 WASHINGTON PARK | Partially Verified - | - |
| 20-09-302-003-0000 | 5107 S UNION AVE | Owned by City - | RS-3 | 3 NEW CITY | Partially Verified - | - |
| 20-03-200-020-0000 | 513 E PERSHING RD | Owned by City - | B3-3 | 3 GRAND BOULEVARD | Partially Verified - | - |
| 20-09-319-015-0000 | 5337 S LOWE AVE | Owned by City - | RS-3 | 3 NEW CITY | Unverified - | - |
| 20-09-200-029-0000 | 4758 S SHIELDS AVE | Owned by City - | RS-3 | 3 FULLER PARK | Unverified - | - |
| 17-34-306-019-0000 | 23 E 36TH PL | Owned by City - | RM-5 | 3 DOUGLAS | Unverified - | _ |
| 20-09-401-013-0000 | 312 W 52ND ST | Owned by City - | RS-3 | 3 FULLER PARK | Unverified - | _ |
| | | | | 3 GRAND BOULEVARD | | |
| 20-03-321-011-0000 | 4641 S INDIANA AVE | Owned by City - | RM-5 | | Partially Verified - | - |
| 20-09-310-005-0000 | 5209 S UNION AVE | Owned by City - | RS-3 | 3 NEW CITY | Partially Verified - | - |
| 20-03-118-004-0000 | 4215 S STATE ST | Owned by City - | M1-2 | 3 GRAND BOULEVARD | Unverified - | - |
| 20-16-204-055-0000 | 5632 S LA SALLE ST | Owned by City - | RS-3 | 3 ENGLEWOOD | Unverified - | - |
| 20-03-320-016-0000 | 4610 S INDIANA AVE | Owned by City - | RM-5 | 3 GRAND BOULEVARD | Partially Verified - | - |
| 20-03-222-030-0000 | 444 E 43RD ST | Owned by City - | B3-3 | 3 GRAND BOULEVARD | Partially Verified - | - |
| 20-09-319-039-0000 | 5312 S WALLACE ST | Owned by City - | RS-3 | 3 NEW CITY | Unverified - | _ |
| 20-03-310-026-0000 | 4442 S CALUMET AVE | Owned by City - | RM-5 | 3 GRAND BOULEVARD | Partially Verified - | _ |
| 20-03-109-037-0000 | 220 E 41ST ST | Owned by City - | RM-5 | 3 GRAND BOULEVARD | Partially Verified - | |
| 20-03-421-030-0000 | 4010 S VINCENNES AVE | Owned by City - | RT-4 | 3 GRAND BOULEVARD | Partially Verified - | |
| | | | | | | |
| 20-09-410-023-0000 | 5253 S PRINCETON AVE | Owned by City - | RS-3 | 3 FULLER PARK | Partially Verified - | - |
| 20-09-200-039-0000 | 324 W 48TH PL | Owned by City - | RS-3 | 3 FULLER PARK | Partially Verified - | - |
| 20-09-201-040-0000 | 4712 S PRINCETON AVE | Owned by City - | RS-3 | 3 FULLER PARK | Partially Verified - | - |
| 20-09-416-056-0000 | 5358 S PRINCETON AVE | Owned by City - | RS-3 | 3 FULLER PARK | Unverified - | - |
| 20-03-422-005-0000 | 425 E 46TH PL | Owned by City - | RM-5 | 3 GRAND BOULEVARD | Partially Verified - | - |
| 20-10-312-020-0000 | 5318 S CALUMET AVE | Owned by City - | RM-5 | 3 WASHINGTON PARK | Partially Verified - | _ |
| 20-03-116-027-0000 | 4144 S CALUMET AVE | Owned by City - | RM-5 | 3 GRAND BOULEVARD | Partially Verified - | _ |
| 17-27-108-001-0000 | 2311 S STATE ST | Owned by City - | DX-3 | 3 NEAR SOUTH SIDE | Partially Verified - | |
| 20-10-123-024-0000 | 5031 S CALUMET AVE | | RM-5 | 3 GRAND BOULEVARD | | |
| 17-34-326-046-0000 | | Owned by City - | B3-3 | 3 DOUGLAS | Partially Verified - | |
| | 306 E PERSHING RD | Owned by City - | | | Partially Verified - | - |
| 20-04-443-035-0000 | 131 W 46TH PL | Owned by City - | M1-2 | 3 FULLER PARK | Partially Verified - | - |
| 20-09-422-047-0000 | 5400 S FEDERAL ST | Owned by City - | M1-2 | 3 WASHINGTON PARK | Partially Verified - | - |
| 20-09-400-018-0000 | 5112 S PRINCETON AVE | Owned by City - | RS-3 | 3 FULLER PARK | Partially Verified - | - |
| 20-09-201-034-0000 | 4803 S SHIELDS AVE | Owned by City - | RS-3 | 3 FULLER PARK | Partially Verified - | - |
| 17-34-313-006-0000 | 13 E 37TH ST | Owned by City - | C1-3 | 3 DOUGLAS | Partially Verified - | - |
| 20-16-205-005-0000 | 5537 S LA SALLE ST | Owned by City - | RS-3 | 3 ENGLEWOOD | Partially Verified - | _ |
| 20-03-424-024-0000 | 542 E 47TH ST | Owned by City - | B1-3 | 3 GRAND BOULEVARD | Unverified - | _ |
| 20-16-205-006-0000 | 5541 S LA SALLE ST | | RS-3 | 3 ENGLEWOOD | Unverified - | |
| | | Owned by City - | | | | - |
| 20-09-416-043-0000 | 5316 S PRINCETON AVE | Owned by City - | RS-3 | 3 FULLER PARK | Unverified - | - |
| 20-10-105-005-0000 | 4704 S DR MARTIN LUTHER KING JR DR | Owned by City - | B1-5 | 3 GRAND BOULEVARD | Partially Verified - | - |
| 20-16-206-072-0000 | 5616 S LAFAYETTE AVE | Owned by City - | RS-3 | 3 WASHINGTON PARK | Partially Verified - | - |
| 20-10-105-004-0000 | 4702 S DR MARTIN LUTHER KING JR DR | Owned by City - | B1-5 | 3 GRAND BOULEVARD | Partially Verified - | - |
| 20-09-401-011-0000 | 316 W 52ND ST | Owned by City - | RS-3 | 3 FULLER PARK | Unverified - | - |
| 20-09-409-019-0000 | 5246 S PRINCETON AVE | Owned by City - | RS-3 | 3 FULLER PARK | Partially Verified - | - |
| 20-09-310-017-0000 | 5241 S UNION AVE | Owned by City - | RS-3 | 3 NEW CITY | Unverified - | - |
| 20-09-319-040-0000 | 5314 S WALLACE ST | Owned by City - | RS-3 | 3 NEW CITY | Unverified - | - |
| 20-16-206-043-0000 | 5647 S PERRY AVE | Owned by City - | RS-3 | 3 WASHINGTON PARK | Partially Verified - | |
| | | | | | , | - |
| 20-09-211-050-0000 | 4954 S PRINCETON AVE | Owned by City - | RS-3 | 3 FULLER PARK | Unverified - | - |
| 20-10-201-010-0000 | 4710 S FORRESTVILLE AVE | Owned by City - | RM-5 | 3 GRAND BOULEVARD | Partially Verified - | - |
| 20-03-122-037-0000 | 4230 S CALUMET AVE | Owned by City - | RM-5 | 3 GRAND BOULEVARD | Partially Verified - | - |
| 20-03-111-020-0000 | 4022 S DR MARTIN LUTHER KING JR DR | Owned by City - | RM-5 | 3 GRAND BOULEVARD | Partially Verified - | - |
| 20-16-206-006-0000 | 35 W GARFIELD BLVD | Owned by City - | RT-4 | 3 WASHINGTON PARK | Partially Verified - | - |
| 17-34-313-007-0000 | 12 E 37TH PL | Owned by City - | C1-3 | 3 DOUGLAS | Unverified - | - |
| 20-10-109-014-0000 | 219 E 48TH ST | Owned by City - | RM-5 | 3 GRAND BOULEVARD | Partially Verified - | _ |
| 20-10-103-014-0000 | 5136 S PRINCETON AVE | Owned by City - | RS-3 | 3 FULLER PARK | Unverified - | - |
| | | | | | | - |
| 20-09-310-024-0000 | 5200 S LOWE AVE | Owned by City - | RS-3 | 3 NEW CITY | Unverified - | - |
| 20-03-418-001-0000 | 601 E 45TH ST | Owned by City - | RT-4 | 3 GRAND BOULEVARD | Partially Verified - | - |
| 20-09-202-030-0000 | 4761 S PRINCETON AVE | Owned by City - | RS-3 | 3 FULLER PARK | Unverified - | - |
| 17-27-108-013-0000 | 2319 S STATE ST | Owned by City - | DX-3 | 3 NEAR SOUTH SIDE | Partially Verified - | - |
| 20-03-422-029-0000 | 4652 S VINCENNES AVE | Owned by City - | C2-1 | 3 GRAND BOULEVARD | Partially Verified - | - |
| 20-10-302-020-0000 | 5122 S INDIANA AVE | Owned by City - | RM-5 | 3 WASHINGTON PARK | Partially Verified - | - |
| 20-09-416-009-0000 | 5327 S SHIELDS AVE | Owned by City - | RS-3 | 3 FULLER PARK | Partially Verified - | _ |
| | 344 W GARFIELD BLVD | Owned by City - | B3-2 | 3 FULLER PARK | Unverified - | - |
| 20-09-415-003-0000 | | | | | | - |
| 20-09-408-024-0000 | 5222 S PRINCETON AVE | Owned by City - | RS-3 | 3 FULLER PARK | Partially Verified - | - |
| 20-04-409-020-0000 | 4423 S WELLS ST | Owned by City - | RS-3 | 3 FULLER PARK | Partially Verified - | - |
| 20-04-414-026-0000 | 4466 S SHIELDS AVE | Owned by City - | RS-3 | 3 FULLER PARK | Unverified - | - |
| 20-10-104-009-0000 | 4743 S PRAIRIE AVE | Owned by City - | RM-5 | 3 GRAND BOULEVARD | Partially Verified - | - |
| 20-09-417-069-0000 | 4743 3 PRAIRIE AVE | | | | and the same of th | |
| | 5430 S WELLS ST | Owned by City - | RS-3 | 3 FULLER PARK | Unverified - | - |
| 20-09-416-002-0000 | | Owned by City - Owned by City - | RS-3 RS-3 | 3 FULLER PARK 3 FULLER PARK | Unverified - Partially Verified - | - |
| | 5430 S WELLS ST | Owned by City - | | | | - - |
| 20-09-416-002-0000 20-10-122-009-0000 | 5430 S WELLS ST 5306 S SHIELDS AVE 5000 S CALUMET AVE | Owned by City - Owned by City - | RS-3 RM-5 | 3 FULLER PARK 3 GRAND BOULEVARD | Partially Verified - Partially Verified - | - - - |
| 20-09-416-002-0000 20-10-122-009-0000 20-03-323-019-0000 | 5430 S WELLS ST 5306 S SHIELDS AVE 5000 S CALUMET AVE 4640 S DR MARTIN LUTHER KING JR DR | Owned by City - Owned by City - Owned by City - | RS-3 RM-5 B3-3 | 3 FULLER PARK 3 GRAND BOULEVARD 3 GRAND BOULEVARD | Partially Verified - Partially Verified - Partially Verified - | - - - |
| 20-09-416-002-0000 20-10-122-009-0000 | 5430 S WELLS ST 5306 S SHIELDS AVE 5000 S CALUMET AVE | Owned by City - Owned by City - | RS-3 RM-5 | 3 FULLER PARK 3 GRAND BOULEVARD | Partially Verified - Partially Verified - | - |

| 20-10-100-032-0000 | | | | | | |
|----------------------------------------------------------------------------------------------------------------------------------------------------------------------------------------------------------------------------------------------------------------------------------------------------------------------------------------------------------------------------------------------------------------------------------------------------------------------------------------------------------------------------------------------------------------------------------------------------------------------------------------------------------------------------------------------------------------------------------------------------------------------------------------------------------------------------------------------------------------------------------------------------|---------------------------------------------------------------------------------------------------------------------------------------------------------------------------------------------------------------------------------------------------------------------------------------------------------------------------------------------------------------------------------------------------------------------------------------------------------------------------------------------------------------------------------------------------------------------------------------------------------------------------------------------------------------------------------------------------------------------------------------------------------------------------------------------------------------------------------------------------------------------------------------------------------------------------------------------------------------------------|-------------------------------------------------------------------------------------------------------------------------------------------------------------------------------------------------------------------------------------------------------------------------------------------------------------------------------------------------------------------------------------------------------------------------------------------------------------------------------------------------------------------------------------------------------------------------------------------------------------------------------------------------------------------------------------------------------------------------------------------------------------------------------------------------------------------------------------------------------------------------------------------------------------------------------------------------------------|------------------------------------------------------------------------------------------------------------------------------------------------------------------------------------------------------|--------------------------------------------------------------------------------------------------------------------------------------------------------------------------------------------------------------------------------------------------------------------------------------------------------------------------------------------------------------------------------------------------------------------------------------------------------------------------------------------------------------------------------------------------------------------------------------------------------------------------------------------------------------------------------------------------------------------------------------------------------------------------------------------------------------------------------------------------------------------------------------------------------------------------------------------------------------------------------------------------------------------------------------------------------------------------------------------------------------------------------------------------------------------------------------------------------------------------------------------------------------------------------------------------------------------------------------------------------------------------------------------------------------------------------------------------------------------------------------------------------------------------------------------------------------------------------------------------------------------------------------------------------------------------------------------------------------------------------------------------------------------------------------------------------------------------------------------------------------------------------------------------------------------------------------------------------------------------------------------------------------------------------------------------------------------------------------------------------------------------------|----------------------------------------------------------------------------------------------------------------------------------------------------------------------------------------------------------------------------------------------------------------------------------------------------------------------------------------------------------------------------------------------------------------------------------------------------------------------------------------------------------------------------------------------------------------------------------------------------------------------------------------------------------------------------------------------------------------------------------------------------------------------------------------------------------------------------------------------------------------------------------------------------------------------------------------------------------------------------------------------------------------------------------------------------------------------------------------------------------------------------------------------------------------------------------------------------------------------------------------------------------------------------------------------------------------------------------------------------------------------------------------|-------------------------------------------|
| | 4738 S WABASH AVE | Owned by City - | RT-4 | 3 GRAND BOULEVARD | Partially Verified - | - |
| 17-34-306-045-0000 | 3671 S STATE ST | Owned by City - | C2-3 | 3 DOUGLAS | Unverified - | - |
| 20-16-206-026-0000 | 5605 S PERRY AVE | Owned by City - | RS-3 | 3 WASHINGTON PARK | Partially Verified - | - |
| 20-09-310-042-0000 | 5244 S LOWE AVE | Owned by City - | RS-3 | 3 NEW CITY | Unverified - | - |
| 20-03-108-030-0000 | 4005 S MICHIGAN AVE | Owned by City - | M1-3 | 3 GRAND BOULEVARD | Partially Verified - | - |
| 20-10-113-013-0000 | 4935 S WABASH AVE | Owned by City - | RT-4 | 3 GRAND BOULEVARD | Partially Verified - | - |
| 20-03-315-034-0000 | 4546 S PRAIRIE AVE | Owned by City - | RM-5 | 3 GRAND BOULEVARD | Partially Verified - Unverified - | - |
| 20-09-401-002-0000 20-03-400-024-0000 | 325 W 51ST PL 4320 S VERNON AVE | Owned by City - Owned by City - | RS-3 RM-5 | 3 FULLER PARK 3 GRAND BOULEVARD | Partially Verified - | |
| 20-16-206-004-0000 | 41 W GARFIELD BLVD | Owned by City - | RT-4 | 3 WASHINGTON PARK | Partially Verified - | |
| 20-10-312-003-0000 | 5313 S PRAIRIE AVE | Owned by City - | RM-5 | 3 WASHINGTON PARK | Partially Verified - | |
| 20-10-302-036-0000 | 5168 S INDIANA AVE | Owned by City - | RM-5 | 3 WASHINGTON PARK | Partially Verified - | - |
| 20-10-309-009-0000 | 5323 S WABASH AVE | Owned by City - | RT-4 | 3 WASHINGTON PARK | Partially Verified - | - |
| 20-10-305-020-0000 | 5118 S CALUMET AVE | Owned by City - | RM-5 | 3 WASHINGTON PARK | Partially Verified - | - |
| 17-34-323-016-0000 | 3809 S MICHIGAN AVE | Owned by City - | C1-3 | 3 DOUGLAS | Partially Verified - | - |
| 20-09-303-018-0000 | 5135 S LOWE AVE | Owned by City - | RS-3 | 3 NEW CITY | Partially Verified - | - |
| 20-09-211-051-0000 20-09-416-084-0000 | 4956 S PRINCETON AVE 315 W 53RD ST | Owned by City - Owned by City - | RS-3 RS-3 | 3 FULLER PARK 3 FULLER PARK | Unverified - Partially Verified - | - |
| 20-10-209-004-0000 | 4823 S VINCENNES AVE | Owned by City - | RM-5 | 3 GRAND BOULEVARD | Partially Verified - | _ |
| 17-34-308-012-0000 | 3665 S MICHIGAN AVE | Owned by City - | C1-3 | 3 DOUGLAS | Partially Verified - | - |
| 20-04-416-007-0000 | 4445 S PRINCETON AVE | Owned by City - | RS-3 | 3 FULLER PARK | Partially Verified - | - |
| 20-03-304-026-0000 | 4312 S CALUMET AVE | Owned by City - | RM-5 | 3 GRAND BOULEVARD | Partially Verified - | - |
| 17-34-322-017-0000 | 3827 S WABASH AVE | Owned by City - | RM-5 | 3 DOUGLAS | Unverified - | - |
| 20-04-403-020-0000 | 4322 S WENTWORTH AVE | Owned by City - | B3-1 | 3 FULLER PARK | Partially Verified - | - |
| 20-09-416-072-0000 20-03-418-019-0000 | 5442 S PRINCETON AVE 4525 S ST LAWRENCE AVE | Owned by City - | B3-2 RT-4 | 3 FULLER PARK 3 GRAND BOULEVARD | Unverified - Partially Verified - | - |
| 20-09-416-064-0000 | 5416 S PRINCETON AVE | Owned by City - Owned by City - | RS-3 | 3 FULLER PARK | Unverified - | |
| 20-03-120-020-0000 | 4226 S INDIANA AVE | Owned by City - | RM-5 | 3 GRAND BOULEVARD | Partially Verified - | - |
| 20-10-123-008-0000 | 5021 S CALUMET AVE | Owned by City - | RM-5 | 3 GRAND BOULEVARD | Partially Verified - | - |
| 20-09-218-019-0000 | 5045 S SHIELDS AVE | Owned by City - | RS-3 | 3 FULLER PARK | Unverified - | - |
| 20-10-305-042-0000 | 5232 S CALUMET AVE | Owned by City - | RM-5 | 3 WASHINGTON PARK | Partially Verified - | - |
| 17-34-320-021-0000 | 3749 S STATE ST | Owned by City - | C1-3 | 3 DOUGLAS | Unverified - | - |
| 20-10-123-006-0000 | 5017 S CALUMET AVE | Owned by City - | RM-5 | 3 GRAND BOULEVARD | Partially Verified - | - |
| 20-09-401-006-0000 | 315 W 51ST PL | Owned by City - | RS-3 | 3 FULLER PARK | Unverified - | - |
| 20-03-109-040-0000 20-09-211-002-0000 | 4050 S PRAIRIE AVE 323 W 48TH PL | Owned by City - Owned by City - | RM-5 RS-3 | 3 GRAND BOULEVARD 3 FULLER PARK | Partially Verified - Partially Verified - | - |
| 20-03-418-046-0000 | 624 E 46TH ST | Owned by City - | RT-4 | 3 GRAND BOULEVARD | Partially Verified - | - |
| 20-09-416-031-0000 | 5433 S SHIELDS AVE | Owned by City - | RS-3 | 3 FULLER PARK | Unverified - | - |
| 20-16-200-041-0000 | 5560 S SHIELDS AVE | Owned by City - | RS-3 | 3 ENGLEWOOD | Partially Verified - | - |
| 20-09-218-024-0000 | 5010 S PRINCETON AVE | Owned by City - | RS-3 | 3 FULLER PARK | Unverified - | - |
| 17-34-308-029-0000 | 3666 S INDIANA AVE | Owned by City - | C1-3 | 3 DOUGLAS | Partially Verified - | - |
| 20-09-417-016-0000 | 5343 S PRINCETON AVE | Owned by City - | RS-3 | 3 FULLER PARK | Partially Verified - | - |
| 20-16-202-055-0000 | 5540 S WELLS ST | Owned by City - | RS-3 | 3 ENGLEWOOD | Unverified - | - |
| 20-03-400-046-0000 20-09-416-085-0000 | 4311 S VERNON AVE 313 W 53RD ST | Owned by City - Owned by City - | B3-3 RS-3 | 3 GRAND BOULEVARD 3 FULLER PARK | Partially Verified - Partially Verified - | - |
| 20-03-418-016-0000 | 4517 S ST LAWRENCE AVE | Owned by City - | RT-4 | 3 GRAND BOULEVARD | Partially Verified - | - |
| 20-09-409-007-0000 | 324 W 53RD ST | Owned by City - | RS-3 | 3 FULLER PARK | Unverified - | - |
| 20-10-312-015-0000 | 5351 S PRAIRIE AVE | Owned by City - | RM-5 | 3 WASHINGTON PARK | Partially Verified - | - |
| 20-10-301-065-0000 | 5121 S WABASH AVE | Owned by City - | RT-4 | 3 WASHINGTON PARK | Partially Verified - | - |
| 20-16-200-048-0000 | 5546 S SHIELDS AVE | Owned by City - | RS-3 | 3 ENGLEWOOD | Unverified - | - |
| 20-03-421-014-0000 | 420 E 46TH PL | Owned by City - | RM-5 | 3 GRAND BOULEVARD | Unverified - | - |
| 20-10-311-013-0000 20-16-204-002-0000 | 5347 S INDIANA AVE 5525 S WENTWORTH AVE | Owned by City - Owned by City - | RM-5 RT-4 | 3 WASHINGTON PARK 3 ENGLEWOOD | Partially Verified - Unverified - | - |
| 20-03-106-031-0000 | 4030 S WABASH AVE | Owned by City - | RM-5 | 3 GRAND BOULEVARD | Partially Verified - | - |
| 20-09-318-019-0000 | 5345 S UNION AVE | Owned by City - | RS-3 | 3 NEW CITY | Unverified - | |
| 20-09-212-030-0000 | 4949 S PRINCETON AVE | Owned by City - | RS-3 | 3 FULLER PARK | Unverified - | - |
| 20-03-108-005-0000 | 4019 S MICHIGAN AVE | Owned by City - | RM-5 | 3 GRAND BOULEVARD | Unverified - | - |
| 20-04-406-049-0000 | 4420 S SHIELDS AVE | Owned by City - | RS-3 | 3 FULLER PARK | Partially Verified - | - |
| 20-09-417-059-0000 | 5364 S WELLS ST | Owned by City - | RS-3 | 3 FULLER PARK | Unverified - | - |
| 20-09-310-038-0000 17-34-322-021-0000 | 5234 S LOWE AVE 3835 S WABASH AVE | Owned by City - Owned by City - | RS-3 | 3 NEW CITY | Unverified - Unverified - | - |
| 20-10-310-040-0000 | 5334 S INDIANA AVE | Owned by City - Owned by City - | RM-5 RM-5 | 3 DOUGLAS 3 WASHINGTON PARK | Partially Verified - | |
| 20-04-222-016-0000 | 4211 S PRINCETON AVE | Owned by City - | RS-3 | 3 FULLER PARK | Partially Verified - | _ |
| 20-03-311-020-0000 | 4451 S CALUMET AVE | Owned by City - | RM-5 | 3 GRAND BOULEVARD | Partially Verified - | - |
| 20-03-120-016-0000 | 4212 S INDIANA AVE | Owned by City - | RM-5 | 3 GRAND BOULEVARD | Partially Verified - | |
| 20-10-110-028-0000 | 4850 S CALUMET AVE | Owned by City - | RM-5 | | | - |
| 20-10-312-002-0000 | | | | 3 GRAND BOULEVARD | Partially Verified - | - |
| | 5309 S PRAIRIE AVE | Owned by City - | RM-5 | 3 WASHINGTON PARK | Partially Verified - | - |
| 20-09-201-060-0000 | 5309 S PRAIRIE AVE 4760 S PRINCETON AVE | Owned by City - Owned by City - | RM-5 RS-3 | 3 WASHINGTON PARK 3 FULLER PARK | Partially Verified - Partially Verified - | - |
| 20-09-201-060-0000 20-03-311-010-0000 | 5309 S PRAIRIE AVE 4760 S PRINCETON AVE 4413 S CALUMET AVE | Owned by City - Owned by City - Owned by City - | RM-5 RS-3 RM-5 | 3 WASHINGTON PARK 3 FULLER PARK 3 GRAND BOULEVARD | Partially Verified - Partially Verified - Partially Verified - | - |
| 20-09-201-060-0000 20-03-311-010-0000 20-03-310-028-0000 | 5309 S PRAIRIE AVE 4760 S PRINCETON AVE 4413 S CALUMET AVE 4450 S CALUMET AVE | Owned by City - Owned by City - Owned by City - Owned by City - | RM-5 RS-3 RM-5 RM-5 | 3 WASHINGTON PARK 3 FULLER PARK 3 GRAND BOULEVARD 3 GRAND BOULEVARD | Partially Verified - Partially Verified - Partially Verified - Partially Verified - | - - - - - |
| 20-09-201-060-0000 20-03-311-010-0000 | 5309 S PRAIRIE AVE 4760 S PRINCETON AVE 4413 S CALUMET AVE | Owned by City - Owned by City - Owned by City - | RM-5 RS-3 RM-5 | 3 WASHINGTON PARK 3 FULLER PARK 3 GRAND BOULEVARD | Partially Verified - Partially Verified - Partially Verified - | - - - - - |
| 20-09-201-060-0000 20-03-311-010-0000 20-03-310-028-0000 20-04-443-034-0000 17-34-326-019-0000 20-10-123-023-0000 | 5309 S PRAIRIE AVE 4760 S PRINCETON AVE 4413 S CALUMET AVE 4450 S CALUMET AVE 123 W 46TH PL 3841 S GILES AVE 5029 S CALUMET AVE | Owned by City - | RM-5 RS-3 RM-5 RM-5 M1-2 RM-5 RM-5 | 3 WASHINGTON PARK 3 FULLER PARK 3 GRAND BOULEVARD 3 GRAND BOULEVARD 3 FULLER PARK 3 DOUGLAS 3 GRAND BOULEVARD | Partially Verified - | - - - - - - - |
| 20-09-201-060-0000 20-03-311-010-0000 20-03-310-028-0000 20-04-443-034-0000 17-34-326-019-0000 20-10-123-023-0000 20-09-200-021-0000 | 5309 S PRAIRIE AVE 4760 S PRINCETON AVE 4413 S CALUMET AVE 4450 S CALUMET AVE 123 W 46TH PL 3841 S GILES AVE 5029 S CALUMET AVE 4728 S SHIELDS AVE | Owned by City - | RM-5 RS-3 RM-5 RM-5 M1-2 RM-5 RM-5 RS-3 | 3 WASHINGTON PARK 3 FULLER PARK 3 GRAND BOULEVARD 3 GRAND BOULEVARD 3 FULLER PARK 3 DOUGLAS 3 GRAND BOULEVARD 3 FULLER PARK | Partially Verified - Unverified - | - - - - - - - |
| 20-09-201-060-0000 20-03-311-010-0000 20-03-310-028-0000 20-04-443-034-0000 17-34-326-019-0000 20-10-123-023-0000 20-09-200-021-0000 17-34-321-003-0000 | 5309 S PRAIRIE AVE 4760 S PRINCETON AVE 4413 S CALUMET AVE 4450 S CALUMET AVE 123 W 46TH PL 3841 S GILES AVE 5029 S CALUMET AVE 4728 S SHIELDS AVE 3807 S STATE ST | Owned by City - | RM-5 RS-3 RM-5 RM-5 M1-2 RM-5 RM-5 RS-3 C1-3 | 3 WASHINGTON PARK 3 FULLER PARK 3 GRAND BOULEVARD 3 GRAND BOULEVARD 3 FULLER PARK 3 DOUGLAS 3 GRAND BOULEVARD 3 FULLER PARK 3 DOUGLAS 4 FULLER PARK 3 DOUGLAS | Partially Verified - Unverified - Partially Verified - Partially Verified - | - - - - - - - - - |
| 20-09-201-060-0000 20-03-311-010-0000 20-03-310-028-0000 20-04-443-034-0000 17-34-326-019-0000 20-10-123-023-0000 20-09-200-021-0000 17-34-321-003-0000 20-03-418-047-0000 | 5309 S PRAIRIE AVE 4760 S PRINCETON AVE 4413 S CALUMET AVE 4450 S CALUMET AVE 123 W 46TH PL 3841 S GIES AVE 5029 S CALUMET AVE 4728 S SHIELDS AVE 3807 S STATE ST 626 E 46TH ST | Owned by City | RM-5 RS-3 RM-5 RM-5 M1-2 RM-5 RM-5 RS-3 C1-3 RT-4 | 3 WASHINGTON PARK 3 FULLER PARK 3 GRAND BOULEVARD 3 GRAND BOULEVARD 3 FULLER PARK 3 DOUGLS 3 GRAND BOULEVARD 3 FULLER PARK 3 FULLER PARK 3 DOUGLS 3 GRAND BOULEVARD 3 DOUGLS 3 GRAND BOULEVARD | Partially Verified - Unverified - Partially Verified - Partially Verified - Partially Verified - Partially Verified - | - |
| 20-09-201-060-0000 20-03-311-010-0000 20-03-310-028-0000 20-04-443-034-0000 17-34-326-019-0000 20-10-123-023-0000 20-09-200-021-0000 17-34-321-003-0000 20-03-418-047-0000 20-16-204-059-0000 | 5309 S PRAIRIE AVE 4760 S PRINCETON AVE 4413 S CALUMET AVE 4450 S CALUMET AVE 123 W 46TH PL 3841 S GILES AVE 5029 S CALUMET AVE 4728 S SHIELDS AVE 3807 S STATE ST 626 E 46TH ST 5644 S LA SALLE ST | Owned by City | RM-5 RS-3 RM-5 RM-5 M1-2 RM-5 RM-5 RS-3 C1-3 RT-4 | 3 WASHINGTON PARK 3 FULLER PARK 3 GRAND BOULEVARD 3 GRAND BOULEVARD 3 FULLER PARK 3 DOUGLAS 3 GRAND BOULEVARD 3 FULLER PARK 3 DOUGLAS 3 GRAND BOULEVARD 3 GRAND BOULEVARD 3 GRAND BOULEVARD 3 GRAND BOULEVARD 3 ENGLEWOOD | Partially Verified - Unverified - Partially Verified - Partially Verified - Partially Verified - Unverified - Unverified - Unverified - | - |
| 20-09-201-060-0000 20-03-311-010-0000 20-03-310-028-0000 20-04-443-034-0000 17-34-326-019-0000 20-10-123-023-0000 20-09-200-021-0000 17-34-321-003-0000 20-03-418-047-0000 20-03-418-047-0000 20-03-414-022-0000 | 5309 S PRAIRIE AVE 4760 S PRINCETON AVE 4413 S CALUMET AVE 4450 S CALUMET AVE 123 W 46TH PL 3841 S GILES AVE 5029 S CALUMET AVE 4728 S SHIELDS AVE 3807 S STATE ST 626 E 46TH ST 5644 S LA SALLE ST 5344 S SHIELDS AVE | Owned by City - | RM-5 RS-3 RM-5 RM-5 M1-2 RM-5 RM-5 RS-3 C1-3 RT-4 B3-1 RS-3 | 3 WASHINGTON PARK 3 FULLER PARK 3 GRAND BOULEVARD 3 GRAND BOULEVARD 3 FULLER PARK 3 DOUGLAS 3 GRAND BOULEVARD 3 FULLER PARK 3 DOUGLAS 3 GRAND BOULEVARD 3 GRAND BOULEVARD 3 FULLER PARK 7 FULLER PARK 8 FULLER PARK | Partially Verified - Unverified - Partially Verified - | - |
| 20-09-201-060-0000 20-03-311-010-0000 20-03-310-028-0000 20-04-443-034-0000 17-34-326-019-0000 20-10-123-023-0000 20-09-200-021-0000 17-34-321-003-0000 20-03-418-047-0000 20-16-204-059-0000 | 5309 S PRAIRIE AVE 4760 S PRINCETON AVE 4413 S CALUMET AVE 4413 S CALUMET AVE 123 W 46TH PL 3841 S GIES AVE 5029 S CALUMET AVE 4728 S SHIELDS AVE 3807 S STATE ST 626 E 46TH ST 5644 S LA SALLE ST 5344 S SHIELDS AVE | Owned by City | RM-5 RS-3 RM-5 RM-5 M1-2 RM-5 RM-5 RS-3 C1-3 RT-4 | 3 WASHINGTON PARK 3 FULLER PARK 3 GRAND BOULEVARD 3 GRAND BOULEVARD 3 FULLER PARK 3 DOUGLAS 3 GRAND BOULEVARD 3 FULLER PARK 3 DOUGLAS 3 GRAND BOULEVARD 3 GRAND BOULEVARD 3 GRAND BOULEVARD 3 GRAND BOULEVARD 3 ENGLEWOOD | Partially Verified - Unverified - Partially Verified - Partially Verified - Unverified - Unverified - Unverified - Unverified - Unverified - Unverified - | - |
| 20-09-201-060-0000 20-03-311-010-0000 20-03-310-028-0000 20-04-443-034-0000 17-34-326-019-0000 20-09-200-021-0000 17-34-321-003-0000 20-09-200-021-0000 20-03-418-047-0000 20-16-204-059-0000 20-09-414-022-0000 20-09-416-061-0000 | 5309 S PRAIRIE AVE 4760 S PRINCETON AVE 4413 S CALUMET AVE 4450 S CALUMET AVE 123 W 46TH PL 3841 S GILES AVE 5029 S CALUMET AVE 4728 S SHIELDS AVE 3807 S STATE ST 626 E 46TH ST 5644 S LA SALLE ST 5344 S SHIELDS AVE | Owned by City - | RM-5 RS-3 RM-5 RM-5 M1-2 RM-5 RM-5 RS-3 C1-3 RT-4 B3-1 RS-3 RS-3 | 3 WASHINGTON PARK 3 FULLER PARK 3 GRAND BOULEVARD 3 GRAND BOULEVARD 3 FULLER PARK 3 DOUGLS 3 GRAND BOULEVARD 3 FULLER PARK 3 DOUGLS 3 GRAND BOULEVARD 3 GRAND BOULEVARD 3 ENGLEWOOD 3 FULLER PARK 3 FULLER PARK | Partially Verified - Unverified - Partially Verified - | - |
| 20-09-201-060-0000 20-03-311-010-0000 20-03-310-028-0000 20-04-443-034-0000 17-34-326-019-0000 20-19-20-021-0000 17-34-321-003-0000 20-09-200-021-0000 17-34-321-003-0000 20-03-418-047-0000 20-16-204-059-0000 20-09-416-061-0000 20-09-416-061-0000 | 5309 S PRAIRIE AVE 4760 S PRINCETON AVE 4413 S CALUMET AVE 4413 S CALUMET AVE 123 W 46TH PL 3841 S GILES AVE 5029 S CALUMET AVE 4728 S SHIELDS AVE 3807 S STATE ST 5644 S LA SALLE ST 5344 S SHIELDS AVE 5408 S PRINCETON AVE 5409 S SHIELDS AVE | Owned by City | RM-5 RS-3 RM-5 RM-5 M1-2 RM-5 RM-5 RS-3 C1-3 RT-4 B3-1 RS-3 RS-3 | 3 WASHINGTON PARK 3 FULLER PARK 3 GRAND BOULEVARD 3 GRAND BOULEVARD 3 FULLER PARK 3 DOUGLAS 3 GRAND BOULEVARD 3 FULLER PARK 3 DOUGLAS 3 GRAND BOULEVARD 3 GRAND BOULEVARD 3 ENGLEWOOD 3 FULLER PARK 3 FULLER PARK 3 FULLER PARK | Partially Verified - | - |
| 20-09-201-060-0000 20-03-311-010-0000 20-03-310-028-0000 20-04-443-034-0000 17-34-326-019-0000 20-10-123-023-0000 20-09-200-021-0000 17-34-321-003-0000 20-09-416-407-0000 20-16-204-059-0000 20-09-416-061-0000 20-09-416-061-0000 20-09-416-080-0000 20-15-104-010-0000 20-09-318-021-0000 | 5309 S PRAIRIE AVE 4760 S PRINCETON AVE 4413 S CALUMET AVE 4413 S CALUMET AVE 4450 S CALUMET AVE 123 W 46TH PL 3841 S GILES AVE 5029 S CALUMET AVE 4728 S SHIELDS AVE 3807 S STATE ST 5644 S LA SALLE ST 5344 S SHIELDS AVE 5409 S PRINCETON AVE 5409 S SHIELDS AVE 343 E GARFIELD BLVD 5001 S PRINCETON AVE 5349 S UNION AVE | Owned by City | RM-5 RS-3 RM-5 RM-5 RM-5 RM-5 RM-5 RS-3 C1-3 RT-4 B3-1 RS-3 RS-3 RS-3 RS-3 | 3 WASHINGTON PARK 3 FULLER PARK 3 GRAND BOULEVARD 3 GRAND BOULEVARD 3 FULLER PARK 3 DOUGLAS 3 GRAND BOULEVARD 3 FULLER PARK 3 DOUGLAS 3 GRAND BOULEVARD 3 ENGLEWOOD 3 FULLER PARK | Partially Verified - Unverified - Unverified - Unverified - | - |
| 20-09-201-060-0000 20-03-311-010-0000 20-03-310-028-0000 20-04-443-034-0000 17-34-326-019-0000 20-10-123-023-0000 20-09-200-021-0000 17-34-321-003-0000 20-03-418-047-0000 20-09-414-022-0000 20-09-416-080-0000 20-09-416-080-0000 20-09-219-001-00000 20-09-219-001-00000 20-09-219-001-00000 20-09-318-021-00000 20-09-318-021-00000 20-10-103-010-00000 | 5309 S PRAIRIE AVE 4760 S PRINCETON AVE 4413 S CALUMET AVE 4450 S CALUMET AVE 123 W 46TH PL 3841 S GIES AVE 5029 S CALUMET AVE 4728 S SHIELDS AVE 3807 S STATE ST 626 E 46TH ST 5644 S LA SALLE ST 5344 S SHIELDS AVE 5408 S PRINCETON AVE 5409 S SHIELDS AVE 343 E GARFIELD BLVD 5001 S PRINCETON AVE 5494 S UNION AVE 4741 S INDIANA AVE | Owned by City | RM-5 RS-3 RM-5 RM-5 RM-5 RM-5 RM-5 RS-3 RT-4 B3-1 RS-3 RS-3 RS-3 RS-3 RS-3 RS-3 RS-3 RS-3 | 3 WASHINGTON PARK 3 FULLER PARK 3 GRAND BOULEVARD 3 GRAND BOULEVARD 3 FULLER PARK 3 DOUGLAS 3 GRAND BOULEVARD 3 FULLER PARK 3 DOUGLAS 3 GRAND BOULEVARD 3 FULLER PARK 3 DOUGLAS 4 ENGLEWOOD 5 FULLER PARK 5 FULLER PARK 5 FULLER PARK 6 WASHINGTON PARK 7 FULLER PARK 7 FULLER PARK 8 FULLER PARK 9 FULLER PARK 1 FULLER PARK 1 FULLER PARK 1 FULLER PARK 2 FULLER PARK 3 WASHINGTON PARK 3 NEW CITY 3 GRAND BOULEVARD | Partially Verified - Unverified - Partially Verified - Unverified - Partially Verified - Unverified - Unverified - Unverified - Unverified - Unverified - Unverified - | - - - - - |
| 20-09-201-060-0000 20-03-311-0110-0000 20-03-311-0110-0000 20-04-443-034-0000 17-34-326-019-0000 20-09-200-021-0000 17-34-321-003-0000 20-09-200-021-0000 20-03-418-047-0000 20-16-204-059-0000 20-09-416-061-0000 20-09-416-080-0000 20-09-318-021-0000 20-09-318-021-0000 20-09-318-021-0000 20-09-318-021-0000 20-09-318-021-0000 20-04-1222-060-0000 | 5309 S PRAIRIE AVE 4760 S PRINCETON AVE 4413 S CALUMET AVE 4413 S CALUMET AVE 4450 S CALUMET AVE 123 W 46TH PL 3841 S GIES AVE 5029 S CALUMET AVE 4728 S SHIELDS AVE 3807 S STATE ST 626 E 46TH ST 5644 S LA SALLE ST 5448 S PRINCETON AVE 5409 S SHIELDS AVE 4308 S PRINCETON AVE 5409 S SHIELDS AVE 343 E GARFIELD BLVD 5001 S PRINCETON AVE 5349 S UNION AVE 4741 S INDIANA AVE 4721 SINDIANA AVE | Owned by City | RM-5 RS-3 RM-5 RM-5 RM-5 RM-5 RM-5 RS-3 C1-3 RT-4 B3-1 RS-3 RS-3 RS-3 RS-3 RS-3 RS-3 RS-3 RS-3 | 3 WASHINGTON PARK 3 FULLER PARK 3 GRAND BOULEVARD 3 GRAND BOULEVARD 3 FULLER PARK 3 DOUGLAS 3 GRAND BOULEVARD 3 FULLER PARK 3 DOUGLAS 3 GRAND BOULEVARD 3 GRAND BOULEVARD 3 ENGLEWOOD 4 FULLER PARK 3 FULLER PARK 3 FULLER PARK 3 WASHINGTON PARK 5 FULLER PARK 3 IN WASHINGTON PARK 5 FULLER PARK 5 FULLER PARK 7 GRAND BOULEVARD 7 GRAND BOULEVARD | Partially Verified - Unverified - | - |
| 20-09-201-060-0000 20-03-311-010-0000 20-03-310-028-0000 20-04-443-034-0000 17-34-326-019-0000 20-10-123-023-0000 20-09-200-021-0000 17-34-321-003-0000 20-09-210-0000 20-09-416-040-0000 20-09-416-061-0000 20-09-416-080-0000 20-15-104-010-0000 20-09-318-021-0000 20-09-318-021-0000 20-10-103-010-0000 20-09-212-006-00000 20-09-212-006-00000 20-09-212-006-00000 | 5309 S PRAIRIE AVE 4760 S PRINCETON AVE 4413 S CALUMET AVE 4413 S CALUMET AVE 4413 S CALUMET AVE 123 W 46TH PL 3841 S GILES AVE 5029 S CALUMET AVE 4728 S SHELLDS AVE 3807 S STATE ST 626 E 46TH ST 5344 S LA SALLE ST 5344 S S PRINCETON AVE 5408 S PRINCETON AVE 5408 S PRINCETON AVE 5418 E GARFIELD BLVD 5001 S PRINCETON AVE 5424 S WELLS ST 3419 L SINION AVE 4741 S INDIANA AVE 4224 S WELLS ST 317 W 48TH PL | Owned by City | RM-5 RS-3 RM-5 RM-5 RM-5 RM-5 RM-5 RS-3 RT-4 B3-1 RS-3 RS-3 RS-3 RS-3 RS-3 RS-3 RS-3 RS-3 | 3 WASHINGTON PARK 3 FULLER PARK 3 GRAND BOULEVARD 3 GRAND BOULEVARD 3 GRAND BOULEVARD 3 FULLER PARK 3 DOUGLAS 3 GRAND BOULEVARD 3 FULLER PARK 3 DOUGLAS 3 GRAND BOULEVARD 3 GRAND BOULEVARD 3 FULLER PARK 4 FULLER PARK 5 FULLER PARK 5 FULLER PARK 7 FULLER PARK 8 FULLER PARK 9 FULLER PARK 1 FULLER PARK 1 FULLER PARK 1 FULLER PARK 1 FULLER PARK 2 FULLER PARK 3 FULLER PARK 3 FULLER PARK 4 FULLER PARK 5 FULLER PARK 5 FULLER PARK 6 FULLER PARK 7 FULLER PARK | Partially Verified - Unverified - Unverified - Unverified - Unverified - Unverified - Partially Verified - | - - - - - |
| 20-09-201-060-0000 20-03-311-0110-0000 20-03-311-0110-0000 20-04-443-034-0000 17-34-326-019-0000 20-09-200-021-0000 17-34-321-003-0000 20-09-200-021-0000 20-03-418-047-0000 20-16-204-059-0000 20-09-416-061-0000 20-09-416-080-0000 20-09-318-021-0000 20-09-318-021-0000 20-09-318-021-0000 20-09-318-021-0000 20-09-318-021-0000 20-09-222-060-0000 | 5309 S PRAIRIE AVE 4760 S PRINCETON AVE 4413 S CALUMET AVE 4413 S CALUMET AVE 4450 S CALUMET AVE 123 W 46TH PL 3841 S GIES AVE 5029 S CALUMET AVE 4728 S SHIELDS AVE 3807 S STATE ST 626 E 46TH ST 5644 S LA SALLE ST 5448 S PRINCETON AVE 5409 S SHIELDS AVE 4308 S PRINCETON AVE 5409 S SHIELDS AVE 343 E GARFIELD BLVD 5001 S PRINCETON AVE 5349 S UNION AVE 4741 S INDIANA AVE 4721 SINDIANA AVE | Owned by City | RM-5 RS-3 RM-5 RM-5 RM-5 RM-5 RM-5 RS-3 C1-3 RT-4 B3-1 RS-3 RS-3 RS-3 RS-3 RS-3 RS-3 RS-3 RS-3 | 3 WASHINGTON PARK 3 FULLER PARK 3 GRAND BOULEVARD 3 GRAND BOULEVARD 3 FULLER PARK 3 DOUGLAS 3 GRAND BOULEVARD 3 FULLER PARK 3 DOUGLAS 3 GRAND BOULEVARD 3 GRAND BOULEVARD 3 ENGLEWOOD 4 FULLER PARK 3 FULLER PARK 3 FULLER PARK 3 WASHINGTON PARK 5 FULLER PARK 3 IN WASHINGTON PARK 5 FULLER PARK 5 FULLER PARK 7 GRAND BOULEVARD 7 GRAND BOULEVARD | Partially Verified - Unverified - | - - - - - |
| 20-09-201-060-0000 20-03-311-010-0000 20-03-311-010-0000 20-04-443-034-0000 17-34-326-019-0000 20-09-200-021-0000 20-09-200-021-0000 20-03-418-047-0000 20-03-418-047-0000 20-09-414-042-0000 20-09-414-042-0000 20-09-416-061-0000 20-09-319-001-0000 20-09-318-021-0000 20-09-318-021-0000 20-09-318-021-0000 20-09-318-021-0000 20-09-318-021-0000 20-09-318-021-0000 20-09-219-001-0000 20-09-219-001-0000 20-09-219-001-0000 20-09-211-004-0000 20-09-211-004-0000 | 5309 S PRAIRIE AVE 4760 S PRINCETON AVE 4431 S CALUMET AVE 4430 S CALUMET AVE 123 W 46TH PL 3841 S GIES AVE 5029 S CALUMET AVE 4728 S SHIELDS AVE 3807 S STATE ST 626 E 46TH ST 5644 S LA SALLE ST 5344 S SHIELDS AVE 5408 S PRINCETON AVE 5408 S PRINCETON AVE 5409 S SHIELDS AVE 343 E GARFIELD BLVD 5001 S PRINCETON AVE 5471 S VINION AVE 4741 S INDIANN AVE 4742 S WELLS ST 317 W 48TH PL 1718 S DEARBORN ST | Owned by City | RM-5 RS-3 RM-5 RM-5 RM-5 RM-5 RM-5 RS-3 RT-4 B3-1 RS-3 RS-3 RS-3 RS-3 RS-3 RS-3 RS-3 RS-3 | 3 WASHINGTON PARK 3 FULLER PARK 3 GRAND BOULEVARD 3 GRAND BOULEVARD 3 FULLER PARK 3 DOUGLAS 3 GRAND BOULEVARD 3 FULLER PARK 3 DOUGLAS 3 GRAND BOULEVARD 3 FULLER PARK 4 DUGLAS 5 FULLER PARK 5 FULLER PARK 5 FULLER PARK 6 FULLER PARK 7 FULLER PARK 7 FULLER PARK 8 FULLER PARK 9 FULLER PARK 1 FULLER PARK 1 FULLER PARK 2 FULLER PARK 3 FULLER PARK 3 NEW CITY 3 GRAND BOULEVARD 4 FULLER PARK 5 FULLER PARK 5 FULLER PARK 6 FULLER PARK 7 FULLER PARK | Partially Verified - Unverified - Partially Verified - Unverified - Partially Verified - Unverified - | - - - - - |
| 20-92-201-060-0000 20-03-311-0110-0000 20-03-311-0110-0000 20-04-443-034-0000 17-34-326-019-0000 20-09-200-021-0000 20-09-200-021-0000 20-03-418-047-0000 20-03-418-047-0000 20-03-416-061-0000 20-09-416-061-0000 20-09-416-061-0000 20-09-318-021-0000 20-09-318-021-0000 20-09-318-021-0000 20-09-318-021-0000 20-09-318-021-0000 20-09-318-021-0000 20-09-318-021-0000 20-09-318-021-0000 20-09-318-021-0000 20-09-318-021-0000 20-09-318-021-0000 | 5309 S PRAIRIE AVE 4760 S PRINCETON AVE 4413 S CALUMET AVE 4450 S CALUMET AVE 123 W 46TH PL 3841 S GIES AVE 5029 S CALUMET AVE 4728 S SHIELDS AVE 3807 S STATE ST 626 E 46TH ST 5644 S LA SALLE ST 5344 S SHIELDS AVE 5408 S PRINCETON AVE 5408 S PRINCETON AVE 5409 S SHIELDS AVE 343 E GARFIELD BLVD 5001 S PRINCETON AVE 4741 S INDIANA AVE 4741 S INDIANA AVE 4224 S WELLS ST 317 W 48TH PL 1718 S DEARBORN ST 442 E 43RD ST 5009 S SHIELDS AVE 5005 S SHIELDS AVE | Owned by City | RM-5 RS-3 RM-5 RM-5 RM-5 RM-5 RM-5 RS-3 RT-4 B3-1 RS-3 RS-3 RS-3 RS-3 RS-3 RS-3 RS-3 RS-3 | 3 WASHINGTON PARK 3 FULLER PARK 3 GRAND BOULEVARD 3 GRAND BOULEVARD 3 FULLER PARK 3 DOUGLAS 3 GRAND BOULEVARD 3 FULLER PARK 3 DOUGLAS 3 GRAND BOULEVARD 3 FULLER PARK 3 NEW CITY 3 GRAND BOULEVARD 4 FULLER PARK 3 NEW CITY 3 GRAND BOULEVARD 4 FULLER PARK 3 FULLER PARK | Partially Verified - Unverified - Partially Verified - Unverified - Partially Verified - Unverified - Unverified - Unverified - Partially Verified - Unverified - | - - - - - |
| 20-9-201-060-0000 20-03-311-011-0000 20-03-311-011-0000 20-04-443-034-0000 17-34-326-019-0000 20-09-200-021-0000 17-34-321-003-0000 20-09-200-021-0000 20-09-414-022-0000 20-09-414-080-0000 20-09-416-061-0000 20-09-318-021-0000 20-09-318-021-0000 20-09-318-021-0000 20-09-219-001-0000 20-09-219-001-0000 20-09-219-001-0000 20-09-218-022-0000 20-09-218-0000 20-09-218-0000 20-09-218-0000 20-09-218-0000 20-09-218-0000 20-09-218-0000 20-09-218-00000 20-09-218-0000 | 5309 S PRAIRIE AVE 4760 S PRINCETON AVE 4413 S CALUMET AVE 4413 S CALUMET AVE 4450 S CALUMET AVE 123 W 46TH PL 3841 S GIES AVE 5029 S CALUMET AVE 5029 S CALUMET AVE 4728 S SHIELDS AVE 3807 S STATE ST 626 E 46TH ST 5644 S LA SALLE ST 5344 S SHIELDS AVE 5408 S PRINCETON AVE 5409 S SHIELDS AVE 343 E GARFIELD BLVD 5001 S PRINCETON AVE 5349 S UNION AVE 4741 S INDIANA AVE 4224 S WELLS ST 317 W 48TH PL 1718 S DEARBORN ST 442 E 43RD ST 5009 S SHIELDS AVE 5016 S PRINCETON AVE 5016 S SHIELDS AVE | Owned by City | RM-5 RS-3 RM-5 RM-5 RM-5 RM-5 RM-5 RS-3 RT-4 B3-1 RS-3 RS-3 RS-3 RS-3 RS-3 RS-3 RS-3 RS-3 | 3 WASHINGTON PARK 3 FULLER PARK 3 GRAND BOULEVARD 3 GRAND BOULEVARD 3 FULLER PARK 3 DOUGLAS 3 GRAND BOULEVARD 3 FULLER PARK 3 DOUGLAS 3 GRAND BOULEVARD 3 ENGLEWOOD 3 FULLER PARK 3 FULLER PARK 3 FULLER PARK 3 FULLER PARK 3 WASHINGTON PARK 5 FULLER PARK 3 INGER SOUTH SIDE 5 GRAND BOULEVARD 6 GRAND BOULEVARD 7 FULLER PARK 8 FULLER PARK 9 FULLER PARK 9 FULLER PARK 9 FULLER PARK 1 FULLER PARK 1 FULLER PARK 1 FULLER PARK 2 FULLER PARK 3 FULLER PARK 3 FULLER PARK 3 FULLER PARK 4 FULLER PARK 5 FULLER PARK 5 FULLER PARK 6 FULLER PARK 7 FULLER PARK | Partially Verified - Unverified - Unverified - Unverified - Unverified - Partially Verified - Partially Verified - Unverified - | - - - - - |
| 20-09-201-060-0000 20-03-311-010-0000 20-03-311-010-0000 20-03-311-0028-0000 20-04-443-034-0000 17-34-326-019-0000 20-19-200-021-0000 17-34-321-003-0000 20-09-200-021-0000 20-09-414-047-0000 20-09-416-061-0000 20-09-416-061-0000 20-09-416-080-0000 20-15-104-010-0000 20-09-318-021-0000 20-09-213-0000 20-09-213-0000 20-09-213-0000 20-09-213-00000 20-09-213-00000 20-09-213-00000 20-09-213-00000 20-09-213-00000 20-09-213-00000 20-09-213-000000 20-09-213-000000 20-09-213-00000000000000000000000000000000000 | 5309 S PRAIRIE AVE 4760 S PRINCETON AVE 4413 S CALUMET AVE 4430 S CALUMET AVE 123 W 46TH PL 3841 S GILES AVE 5029 S CALUMET AVE 4728 S SHIELDS AVE 3807 S STATE ST 626 E 46TH ST 5344 S SHIELDS AVE 5408 S PRINCETON AVE 5408 S PRINCETON AVE 5409 S SHIELDS AVE 343 E GARFIELD BLVD 5001 S PRINCETON AVE 4741 S INDIANA AVE 4224 S WELLS ST 317 W 48TH PL 1718 S DEARBORN ST 442 E 43RD ST 5009 S SHIELDS AVE 5016 S PRINCETON AVE 5316 S PRINCETON AVE 5316 S WELLS ST 317 W 48TH PL 1718 S DEARBORN ST 442 E 43RD ST 5009 S SHIELDS AVE 5016 S PRINCETON AVE 5314 S WABASH AVE 5314 S WABASH AVE | Owned by City | RM-5 RS-3 RM-5 RM-5 RM-5 RM-5 RS-3 C1-3 RT-4 B3-1 RS-3 RS-3 RS-3 RS-3 RS-3 RS-3 RM-5 RS-3 RS-3 RS-3 RS-3 RS-3 RS-3 RS-3 RS-3 | 3 WASHINGTON PARK 3 FULLER PARK 3 GRAND BOULEVARD 3 FULLER PARK 3 DOUGLAS 3 GRAND BOULEVARD 3 FULLER PARK 3 FULLER PARK 3 FULLER PARK 3 WASHINGTON PARK 3 FULLER PARK 3 NEW CITT 3 GRAND BOULEVARD 3 FULLER PARK 3 NEW CITT 3 GRAND BOULEVARD 4 FULLER PARK 5 FULLER PARK 5 FULLER PARK 6 FULLER PARK 7 FULLER PARK 7 FULLER PARK 8 FULLER PARK 9 FULLER PARK 9 FULLER PARK 1 FULLER PARK 2 FULLER PARK 3 FULLER PARK | Partially Verified - Unverified - Unverified - Unverified - Partially Verified - Unverified - | - - - - - |
| 20-9-201-060-0000 20-03-311-0110-0000 20-03-311-0110-0000 20-04-443-034-0000 17-34-326-019-0000 20-09-200-021-0000 20-09-200-021-0000 20-09-414-022-0000 20-09-414-0402-0000 20-09-414-040-0000 20-09-418-047-0000 20-09-418-047-0000 20-09-318-021-0000 20-09-318-021-0000 20-09-318-021-0000 20-09-318-021-0000 20-09-219-001-0000 20-09-219-001-0000 20-09-219-001-0000 20-09-219-001-0000 20-09-219-001-0000 20-09-219-001-0000 20-09-219-001-0000 20-09-219-001-0000 20-09-219-001-0000 20-09-219-001-0000 20-09-218-027-0000 20-09-218-027-0000 20-09-218-027-0000 20-09-218-027-0000 20-09-218-027-0000 20-09-218-027-0000 20-09-417-053-0000 20-09-417-053-0000 20-09-417-053-0000 | 5309 S PRAIRIE AVE 4760 S PRINCETON AVE 4413 S CALUMET AVE 4450 S CALUMET AVE 123 W 46TH PL 3841 S GIES AVE 5029 S CALUMET AVE 4728 S SHIELDS AVE 3807 S STATE ST 626 E 46TH ST 5644 S LA SALLE ST 5344 S SHIELDS AVE 5408 S PRINCETON AVE 5408 S PRINCETON AVE 5409 S SHIELDS AVE 343 E GARFIELD BLVD 5001 S PRINCETON AVE 4741 S INDIANA AVE 4741 S INDIANA AVE 4724 S WELLS ST 317 W 48TH PL 1718 S DEARBORN ST 442 E 43RD ST 5009 S SHIELDS AVE 5016 S PRINCETON AVE 5314 S WABASH AVE 5314 S WABLS ST 5443 S STEWART AVE | Owned by City | RM-5 RS-3 RM-5 RM-5 RM-5 RM-5 RM-5 RS-3 RT-4 B3-1 RS-3 RS-3 RS-3 RS-3 RS-3 RS-3 RS-3 RS-3 | 3 WASHINGTON PARK 3 FULLER PARK 3 GRAND BOULEVARD 3 GRAND BOULEVARD 3 FULLER PARK 3 DOUGLAS 3 GRAND BOULEVARD 3 FULLER PARK 3 DOUGLAS 3 GRAND BOULEVARD 3 FULLER PARK 3 NEW CITY 3 GRAND BOULEVARD 4 FULLER PARK 3 NEW CITY 3 GRAND BOULEVARD 5 FULLER PARK 3 FULLER PARK | Partially Verified - Unverified - Partially Verified - Unverified - Partially Verified - Unverified - | - - - - - |
| 20-9-201-060-0000 20-03-311-011-0000 20-03-311-011-0000 20-03-410-028-0000 20-04-443-034-0000 17-34-326-019-0000 20-09-200-021-0000 17-34-321-003-0000 20-09-200-021-0000 20-09-416-061-0000 20-09-416-061-0000 20-09-416-061-0000 20-09-318-021-0000 20-09-318-021-0000 20-09-219-001-0000 20-09-219-001-0000 20-09-218-027-0000 20-09-218-027-0000 20-09-218-0000 20-09-218-0000 20-09-218-0000 20-09-218-0000 20-09-218-0000 20-09-218-0000 20-09-218-00000 20-09-218-0000 20-09-218-0000 20-09-218-0000 20-09-218-0000 20-09-218-0000 20-09-218-0000 20-09-218-0000 20-09-218-0000 20-09-218-0000 20-09-417-053-0000 20-09-417-053-0000 20-09-417-053-0000 | 5309 S PRAIRIE AVE 4760 S PRINCETON AVE 4413 S CALUMET AVE 4413 S CALUMET AVE 4450 S CALUMET AVE 123 W 46TH PL 3841 S GIES AVE 5029 S CALUMET AVE 5029 S CALUMET AVE 4728 S SHIELDS AVE 3807 S STATE ST 626 E 46TH ST 5644 S LA SALLE ST 5344 S SHIELDS AVE 5408 S PRINCETON AVE 5409 S SHIELDS AVE 343 E GARFIELD BLVD 5001 S PRINCETON AVE 5349 S UNION AVE 4741 S INDIANA AVE 4224 S WELLS ST 317 W 48TH PL 1718 S DEARBORN ST 442 E 43RD ST 5009 S SHIELDS AVE 3549 S SHIELDS AVE 3541 S WABRABORN ST 442 E 43RD ST 5009 S SHIELDS AVE 5344 S WELLS ST 3144 S WELLS ST 3154 S WABASH AVE 3544 S WELLS ST 3443 S STEWART AVE 4433 S STEWART AVE 4624 S ST LAWRENCE AVE | Owned by City | RM-5 RS-3 RM-5 RM-5 RM-5 RM-5 RM-5 RM-5 RM-5 RS-3 RT-4 B3-1 RS-3 RS-3 RS-3 RS-3 RS-3 RS-3 RS-3 RS-3 | 3 WASHINGTON PARK 3 FULLER PARK 3 GRAND BOULEVARD 3 GRAND BOULEVARD 3 FULLER PARK 3 DOUGLAS 3 GRAND BOULEVARD 3 FULLER PARK 3 DOUGLAS 3 GRAND BOULEVARD 3 ENGLEWOOD 5 FULLER PARK 3 FULLER PARK 3 FULLER PARK 3 FULLER PARK 3 FULLER PARK 4 FULLER PARK 5 FULLER PARK 7 FULLER PARK 7 FULLER PARK 8 FULLER PARK 9 GRAND BOULEVARD 1 GRAND BOULEVARD 1 GRAND BOULEVARD 1 FULLER PARK 3 FULLER PARK 5 FULLER PARK 6 FULLER PARK 7 FULLER PARK | Partially Verified - Unverified - Unverified - Unverified - Unverified - Partially Verified - Unverified - Unverified - Partially Verified - Unverified - | - - - - - |
| 20-9-201-060-0000 20-03-311-0110-0000 20-03-311-0110-0000 20-04-443-034-0000 17-34-326-019-0000 20-09-200-021-0000 20-09-200-021-0000 20-09-414-022-0000 20-09-414-0402-0000 20-09-414-040-0000 20-09-418-047-0000 20-09-418-047-0000 20-09-318-021-0000 20-09-318-021-0000 20-09-318-021-0000 20-09-318-021-0000 20-09-219-001-0000 20-09-219-001-0000 20-09-219-001-0000 20-09-219-001-0000 20-09-219-001-0000 20-09-219-001-0000 20-09-219-001-0000 20-09-219-001-0000 20-09-219-001-0000 20-09-219-001-0000 20-09-218-027-0000 20-09-218-027-0000 20-09-218-027-0000 20-09-218-027-0000 20-09-218-027-0000 20-09-218-027-0000 20-09-417-053-0000 20-09-417-053-0000 20-09-417-053-0000 | 5309 S PRAIRIE AVE 4760 S PRINCETON AVE 4413 S CALUMET AVE 4450 S CALUMET AVE 123 W 46TH PL 3841 S GIES AVE 5029 S CALUMET AVE 4728 S SHIELDS AVE 3807 S STATE ST 626 E 46TH ST 5644 S LA SALLE ST 5344 S SHIELDS AVE 5408 S PRINCETON AVE 5408 S PRINCETON AVE 5409 S SHIELDS AVE 343 E GARFIELD BLVD 5001 S PRINCETON AVE 4741 S INDIANA AVE 4741 S INDIANA AVE 4724 S WELLS ST 317 W 48TH PL 1718 S DEARBORN ST 442 E 43RD ST 5009 S SHIELDS AVE 5016 S PRINCETON AVE 5314 S WABASH AVE 5314 S WABLS ST 5443 S STEWART AVE | Owned by City | RM-5 RS-3 RM-5 RM-5 RM-5 RM-5 RM-5 RS-3 RT-4 B3-1 RS-3 RS-3 RS-3 RS-3 RS-3 RS-3 RS-3 RS-3 | 3 WASHINGTON PARK 3 FULLER PARK 3 GRAND BOULEVARD 3 GRAND BOULEVARD 3 FULLER PARK 3 DOUGLAS 3 GRAND BOULEVARD 3 FULLER PARK 3 DOUGLAS 3 GRAND BOULEVARD 3 FULLER PARK 3 NEW CITY 3 GRAND BOULEVARD 4 FULLER PARK 3 NEW CITY 3 GRAND BOULEVARD 5 FULLER PARK 3 FULLER PARK | Partially Verified - Unverified - Partially Verified - Unverified - Partially Verified - Unverified - | - - - - - |
| 20-09-201-060-0000 20-03-311-010-0000 20-03-311-010-0000 20-03-311-0028-0000 20-04-443-034-0000 17-34-326-019-0000 20-19-200-021-0000 17-34-321-003-0000 20-09-200-021-0000 20-09-414-022-0000 20-09-416-061-0000 20-09-416-061-0000 20-09-416-080-0000 20-103-010-0000 20-09-218-001-0000 20-09-218-001-0000 20-09-218-001-0000 20-09-218-004-022-0000 20-09-218-004-0000 20-09-218-004-0000 20-09-218-004-0000 20-09-218-004-0000 20-09-218-004-0000 20-09-218-004-0000 20-09-417-053-0000 20-09-417-053-0000 20-09-417-053-0000 20-09-417-052-0000 | 5309 S PRAIRIE AVE 4760 S PRINCETON AVE 4413 S CALUMET AVE 4430 S CALUMET AVE 123 W 46TH PL 3841 S GILES AVE 5029 S CALUMET AVE 4728 S SHIELDS AVE 3807 S STATE ST 626 E 46TH ST 5444 S LA SALLE ST 5344 S SHIELDS AVE 5408 S PRINCETON AVE 5408 S PRINCETON AVE 5409 S SHIELDS AVE 343 E GARFIELD BLVD 5001 S PRINCETON AVE 4741 S INDIANA AVE 4224 S WELLS ST 317 W 48TH PL 1718 S DEARBORN ST 442 E 43RD ST 5009 S SHIELDS AVE 5016 S PRINCETON AVE 5314 S WABASH AVE 5344 S WELLS ST 4438 S STEWART AVE 4624 S ST LAWRENCE AVE 5413 S PRINCETON AVE | Owned by City | RM-5 RS-3 RM-5 RM-5 RM-5 RM-5 RM-5 RS-3 RT-4 RS-3 RS-3 RS-3 RS-3 RS-3 RS-3 RS-3 RS-3 | 3 WASHINGTON PARK 3 FULLER PARK 3 GRAND BOULEVARD 3 GRAND BOULEVARD 3 FOR AND BOULEVARD 3 FULLER PARK 3 DOUGLAS 3 GRAND BOULEVARD 3 FULLER PARK 3 DOUGLAS 3 GRAND BOULEVARD 3 FULLER PARK 3 FULLER PARK 3 FULLER PARK 3 FULLER PARK 3 WASHINGTON PARK 3 FULLER PARK 3 FULLER PARK 3 NEW CITY 3 GRAND BOULEVARD 3 FULLER PARK 3 NEW CITY 3 GRAND BOULEVARD 3 FULLER PARK 4 FULLER PARK 5 FULLER PARK 5 FULLER PARK 5 FULLER PARK 5 FULLER PARK 6 FULLER PARK 7 FULLER PARK 7 FULLER PARK 8 FULLER PARK 9 FULLER PARK | Partially Verified - Unverified - Unverified - Unverified - Unverified - Unverified - Partially Verified - Unverified - Unverified - Partially Verified - Unverified - | - - - - - |
| 20-92-201-060-0000 20-03-311-0110-0000 20-03-311-0110-0000 20-04-443-034-0000 17-34-326-019-0000 20-09-200-021-0000 20-09-200-021-0000 20-09-414-022-0000 20-09-414-0402-0000 20-09-414-040-0000 20-09-416-061-0000 20-09-318-021-0000 20-09-318-021-0000 20-09-318-021-0000 20-09-318-021-0000 20-09-318-021-0000 20-09-219-001-0000 20-09-219-001-0000 20-09-219-001-0000 20-09-218-00000 20-09-218-00000 20-09-218-00000 20-09-218-00000 20-09-218-00000 20-09-218-00000 20-09-218-00000 20-09-218-00000 20-09-417-053-00000 20-09-417-053-00000 20-09-417-053-00000 20-09-417-028-00000 20-09-417-028-00000 20-09-417-028-00000 20-09-417-028-00000 20-09-417-028-00000 20-09-417-028-00000 20-09-417-028-00000 20-09-417-028-00000 20-09-417-028-00000 | 5309 S PRAIRIE AVE 4760 S PRINCETON AVE 4413 S CALUMET AVE 4430 S CALUMET AVE 123 W 46TH PL 5029 S CALUMET AVE 5029 S CALUMET AVE 5029 S CALUMET AVE 5039 S CALUMET AVE 5048 S SHIELDS AVE 5048 S SHELDS AVE 5048 S PRINCETON AVE 5408 S PRINCETON AVE 5408 S PRINCETON AVE 5409 S SHELDS AVE 5010 S PRINCETON AVE 5401 S PRINCETON AVE 5401 S PRINCETON AVE 5402 S SHELDS AVE 5403 S SHELDS AVE 5403 S SHELDS AVE 5404 S PRINCETON AVE 5405 S PRINCETON AVE 5415 S WABASH PL 1718 S DEARBORN ST 442 E 43RD ST 5009 S SHELDS AVE 5016 S PRINCETON AVE 5314 S WABASH AVE 5344 S WELLS ST 4433 S STEWART AVE 4624 S ST LAWRENCE AVE 5411 S PRINCETON AVE 5526 S PERRY AVE 4525 E 45TH PL | Owned by City | RM-5 RS-3 RM-5 RM-5 RM-5 RM-5 RM-5 RM-5 RM-5 RS-3 RT-4 B3-1 RS-3 RS-3 RS-3 RS-3 RS-3 RS-3 RS-3 RS-3 | 3 WASHINGTON PARK 3 FULLER PARK 3 GRAND BOULEVARD 3 GRAND BOULEVARD 3 GRAND BOULEVARD 3 FULLER PARK 3 DOUGLAS 3 GRAND BOULEVARD 3 FULLER PARK 3 DOUGLAS 3 GRAND BOULEVARD 3 FULLER PARK 3 FULLER PARK 3 FULLER PARK 3 FULLER PARK 3 WASHINGTON PARK 3 FULLER PARK 3 NEW CITY 3 GRAND BOULEVARD 3 FULLER PARK 3 NEW CITY 3 GRAND BOULEVARD 3 FULLER PARK 3 FULLER PARK 4 FULLER PARK 5 FULLER PARK 5 FULLER PARK 6 FULLER PARK 7 FULLER PARK 8 FULLER PARK 9 FULLER PARK | Partially Verified - Unverified - Unverified - Unverified - Unverified - Unverified - Partially Verified - Unverified - Partially Verified - Unverified - Partially Verified - | - - - - - |
| 20-92-201-060-0000 20-03-311-0110-0000 20-03-311-0110-0000 20-04-443-034-0000 17-34-326-019-0000 20-09-200-021-0000 20-09-200-021-0000 20-09-418-047-0000 20-09-414-022-0000 20-09-416-061-0000 20-09-416-061-0000 20-09-416-061-0000 20-09-318-021-0000 20-09-318-021-0000 20-09-318-021-0000 20-09-318-021-0000 20-09-318-021-0000 20-09-219-001-0000 20-09-219-001-0000 20-09-218-00000 20-09-218-00000 20-09-218-00000 20-09-218-00000 20-09-218-00000 20-09-417-025-00000 20-09-417-025-00000 20-09-417-025-00000 20-09-417-025-00000 20-09-417-025-00000 20-09-417-025-00000 20-09-417-025-00000 20-09-417-025-00000 20-09-417-025-00000 20-09-417-025-00000 20-09-417-025-00000 20-09-417-025-00000 20-09-417-025-00000 20-09-417-025-00000 20-09-417-025-00000 20-09-417-025-00000 20-09-417-025-00000 20-09-417-025-00000 20-09-417-025-00000 | 5309 S PRAIRIE AVE 4760 S PRINCETON AVE 4413 S CALUMET AVE 4450 S CALUMET AVE 123 W 46TH PL 3841 S GIES AVE 5029 S CALUMET AVE 4728 S SHIELDS AVE 3807 S STATE ST 626 E 46TH ST 5644 S LA SALLE ST 5344 S SHIELDS AVE 5408 S PRINCETON AVE 5408 S PRINCETON AVE 5409 S SHIELDS AVE 343 E GARFIELD BLVD 5001 S PRINCETON AVE 5415 S PRINCETON AVE 5424 S WELLS ST 317 W 48TH PL 1718 S DEARBORN ST 442 E 43RD ST 5009 S SHIELDS AVE 5016 S PRINCETON AVE 5344 S WELLS ST 4438 S ST EVENET ST 4441 S ST STEWART AVE 4624 S ST LAWRENCE AVE 5443 S S TEWART AVE 4624 S ST LAWRENCE AVE 5526 S PERRY AVE 425 E 45TH PL 4951 S PRINCETON AVE 5526 S PERRY AVE 4625 S S PERRY AVE 4625 S S PERRY AVE 4626 S S A SALLE ST | Owned by City | RM-5 RS-3 RM-5 RM-5 RM-5 RM-5 RM-5 RM-5 RM-5 RS-3 RT-4 B3-1 RS-3 RS-3 RS-3 RS-3 RS-3 RS-3 RS-3 RS-3 | 3 WASHINGTON PARK 3 FULLER PARK 3 GRAND BOULEVARD 3 GRAND BOULEVARD 3 FOR BOULEVARD 3 FULLER PARK 3 DOUGLAS 3 GRAND BOULEVARD 3 FULLER PARK 3 DOUGLAS 3 GRAND BOULEVARD 3 FULLER PARK 3 NEW CITY 3 GRAND BOULEVARD 3 GRAND BOULEVARD 3 FULLER PARK 3 NEW CITY 3 GRAND BOULEVARD 3 FULLER PARK 3 GRAND BOULEVARD 3 FULLER PARK | Partially Verified - Unverified - Unverified - Unverified - Unverified - Partially Verified - Partially Verified - Partially Verified - Unverified - Partially Verified - | - - - - - |
| 20-9-201-060-0000 20-03-311-011-0000 20-03-311-010-0000 20-03-410-028-0000 20-04-443-034-0000 17-34-326-019-0000 20-09-200-021-0000 17-34-321-003-0000 20-09-200-021-0000 20-09-416-081-0000 20-09-416-081-0000 20-09-416-081-0000 20-09-318-021-0000 20-09-318-021-0000 20-09-219-001-0000 20-09-219-001-0000 20-09-218-027-0000 20-09-218-027-0000 20-09-218-0000 20-09-218-0000 20-09-218-0000 20-09-218-0000 20-09-218-0000 20-09-218-0000 20-09-218-00000 20-09-218-0000 20-09-218-0000 20-09-218-0000 20-09-218-0000 20-09-218-0000 20-09-218-0000 20-09-218-0000 20-09-218-0000 20-09-218-0000 20-09-218-027-0000 20-09-218-027-0000 20-09-218-027-0000 20-09-218-027-0000 20-09-218-027-0000 20-09-218-027-0000 20-09-218-027-0000 20-09-218-027-0000 20-09-218-027-0000 20-09-218-027-0000 20-09-218-028-0000 20-09-218-028-0000 20-09-218-038-0000 20-09-218-048-0000 20-09-218-048-0000 | 5309 S PRAIRIE AVE 4760 S PRINCETON AVE 4413 S CALUMET AVE 4413 S CALUMET AVE 4413 S CALUMET AVE 123 W 46TH PL 13841 S GILES AVE 5029 S CALUMET AVE 4728 S SHIELDS AVE 3807 S STATE ST 626 E 46TH ST 5444 S LA SALLE ST 5344 S S PRINCETON AVE 5408 S PRINCETON AVE 5408 S PRINCETON AVE 5408 S PRINCETON AVE 5409 S SHIELDS AVE 343 E GARFIELD BLVD 5001 S PRINCETON AVE 4741 S INDIANA AVE 4224 S WELLS ST 317 W 48TH PL 1718 S DEARBORN ST 442 E 43RD ST 5009 S SHIELDS AVE 5344 S WELLS ST 4433 S STEWART AVE 4624 S T LAWRENCE AVE 5411 S PRINCETON AVE 5526 S PERRY AVE 4251 S PRINCETON AVE 5526 S PERRY AVE | Owned by City | RM-5 RS-3 RM-5 RM-5 RM-5 RM-5 RM-5 RM-5 RM-5 RM-5 | 3 WASHINGTON PARK 3 FULLER PARK 3 GRAND BOULEVARD 3 FULLER PARK 3 FULLER PARK 3 FULLER PARK 3 FULLER PARK 4 FULLER PARK 5 FULLER PARK 6 FULLER PARK 7 FULLER PARK 8 FULLER PARK 9 FULLER PARK 1 FULLER PARK 1 FULLER PARK 1 FULLER PARK 2 FULLER PARK 3 FULLER PARK 3 FULLER PARK 4 FULLER PARK 5 FULLER PARK 6 GRAND BOULEVARD 7 FULLER PARK 7 FULLER PARK 8 FULLER PARK 9 FULLER PARK 9 FULLER PARK 1 FULLER PARK 9 FULLER PARK 1 FULLER PARK 1 FULLER PARK 9 FULLER PARK 1 FULLER PARK 2 GRAND BOULEVARD 3 FULLER PARK 3 GRAND BOULEVARD 3 FULLER PARK 1 GRAND BOULEVARD 3 FULLER PARK 3 FULLER PARK 4 GRAND BOULEVARD 3 FULLER PARK 5 GRAND BOULEVARD 6 GRAND BOULEVARD 7 GR | Partially Verified - Unverified - Partially Verified - Unverified - Unverified - Partially Verified - Unverified - Partially Verified - | - - - - - |
| 20-92-201-060-0000 20-03-311-0110-0000 20-03-311-0110-0000 20-04-443-034-0000 17-34-326-019-0000 20-09-200-021-0000 20-09-200-021-0000 20-09-418-047-0000 20-09-414-022-0000 20-09-416-061-0000 20-09-416-061-0000 20-09-416-061-0000 20-09-318-021-0000 20-09-318-021-0000 20-09-318-021-0000 20-09-318-021-0000 20-09-318-021-0000 20-09-219-001-0000 20-09-219-001-0000 20-09-218-00000 20-09-218-00000 20-09-218-00000 20-09-218-00000 20-09-218-00000 20-09-417-025-00000 20-09-417-025-00000 20-09-417-025-00000 20-09-417-025-00000 20-09-417-025-00000 20-09-417-025-00000 20-09-417-025-00000 20-09-417-025-00000 20-09-417-025-00000 20-09-417-025-00000 20-09-417-025-00000 20-09-417-025-00000 20-09-417-025-00000 20-09-417-025-00000 20-09-417-025-00000 20-09-417-025-00000 20-09-417-025-00000 20-09-417-025-00000 20-09-417-025-00000 | 5309 S PRAIRIE AVE 4760 S PRINCETON AVE 4413 S CALUMET AVE 4450 S CALUMET AVE 123 W 46TH PL 3841 S GIES AVE 5029 S CALUMET AVE 4728 S SHIELDS AVE 3807 S STATE ST 626 E 46TH ST 5644 S LA SALLE ST 5344 S SHIELDS AVE 5408 S PRINCETON AVE 5408 S PRINCETON AVE 5409 S SHIELDS AVE 343 E GARFIELD BLVD 5001 S PRINCETON AVE 5415 S PRINCETON AVE 5424 S WELLS ST 317 W 48TH PL 1718 S DEARBORN ST 442 E 43RD ST 5009 S SHIELDS AVE 5016 S PRINCETON AVE 5344 S WELLS ST 4438 S ST EVENET ST 4441 S ST STEWART AVE 4624 S ST LAWRENCE AVE 5443 S S TEWART AVE 4624 S ST LAWRENCE AVE 5526 S PERRY AVE 425 E 45TH PL 4951 S PRINCETON AVE 5526 S PERRY AVE 4625 S S PERRY AVE 4625 S S PERRY AVE 4626 S S A SALLE ST | Owned by City | RM-5 RS-3 RM-5 RM-5 RM-5 RM-5 RM-5 RM-5 RM-5 RS-3 RT-4 B3-1 RS-3 RS-3 RS-3 RS-3 RS-3 RS-3 RS-3 RS-3 | 3 WASHINGTON PARK 3 FULLER PARK 3 GRAND BOULEVARD 3 GRAND BOULEVARD 3 FOR BOULEVARD 3 FULLER PARK 3 DOUGLAS 3 GRAND BOULEVARD 3 FULLER PARK 3 DOUGLAS 3 GRAND BOULEVARD 3 FULLER PARK 3 NEW CITY 3 GRAND BOULEVARD 3 GRAND BOULEVARD 3 FULLER PARK 3 NEW CITY 3 GRAND BOULEVARD 3 FULLER PARK 3 GRAND BOULEVARD 3 FULLER PARK | Partially Verified - Unverified - Unverified - Unverified - Unverified - Partially Verified - Partially Verified - Partially Verified - Unverified - Partially Verified - | - - - - - |

| 20-03-122-035-0000 | | | | | | |
|--------------------------------------------------------------------------------------------------------------------------------------------------------------------------------------------------------------------------------------------------------------------------------------------------------------------------------------------------------------------------------------------------------------------------------------------------------------------------------------------------------------------------------------------------------------------------------------------------------------------------------------------------------------------------------------------------------------------------------------------------------------------------------------------------------------------------------------------------------------------------------------------------------------------------------------------------------------------------------------------------------------------------------------------------------------------------------------------------------------------------------------------------------------------------------------------------------------------------------------------------------------------------------------------------------------------------------------------------------------------------------------------------------------------------------------------------------------------------------------------------------------------------------------------------------------------------------------------------------------------------------------------------------------------------------------------------------------------------------------------------------------------------------------------------------------------------------------------------------------------------------------------------------------------------------------------------------------------------------------------------------------------------------------------------------------------------------------------------------------------------------|--------------------------------------------------------------------------------------------------------------------------------------------------------------------------------------------------------------------------------------------------------------------------------------------------------------------------------------------------------------------------------------------------------------------------------------------------------------------------------------------------------------------------------------------------------------------------------------------------------------------------------------------------------------------------------------------------------------------------------------------------------------------------------------------------------------------------------------------------------------------------------------------------------------------------------------------------------------------------------------------------------------------------------------------------------------------------------------------------------------------------------------------------------------------------------------------------------------------------------------------------------------------------------------------------------------------------------------------------------------------------------------------------------------------------------------------------------------------------------------------------------------------------------------------------------------------------------------------------------------------------------------------------------------------------------------------------------------------------------------------------------------------------------------------------------------------------------------------------------------------------------------------------------------------------------------------------------------------------------------------------------------------------------------------------------------------------------------------------------------------------------|-----------------------------------------------------------------------------------------------------------------------------------------------------------------------------------------------------------------------------------------------------------------------------------------------------------------------------------------------------------------------------------------------------------------------------------------------------------------------------------------------------------------------------------------------------------------------------------------------------------------------------------------------------------------------------------------------------------------------------------------------------------------------------------------------------------------------------------------------------------------------------------------------------------------------------------------------------------------------------------------------------------------------------------------------------------------------------------------------------------------------------------------------------------------------------------------------------------------------------------------------------------------------------------------------------------------------------------------------------------------------------------------------------------------------------------------------------------------------------------------------------------------------------------------------------------------------------------------------------------------------------------------------------------------------------------------------------------------------------------------------------------------------------------------------------------------------------------------------------------------|------------------------------------------------------------------------------------------------------------------------------------------------------|--------------------------------------------------------------------------------------------------------------------------------------------------------------------------------------------------------------------------------------------------------------------------------------------------------------------------------------------------------------------------------------------------------------------------------------------------------------------------------------------------------------------------------------------------------------------------------------------------------------------------------------------------------------------------------------------------------------------------------------------------------------------------------------------------------------------------------------------------------------------------------------------------------------------------------------------------------------------------------------------------------------------------------------------------------------------------------------------------------------------------------------------------------------------------------------------------------------------------------------------------------------------------------------------------------------------------------------------------------------------------------------------------------------------------------------------------------------------------------------------------------------------------------------------------------------------------------------------------------------------------------------------------------------------------------------------------------------------------------------------------------------------------------------------------------------------------------------------------------------------------------------------------------------------------------------------------------------------------------------------------------------------------------------------------------------------------------------------------------------------------------|--------------------------------------------------------------------------------------------------------------------------------------------------------------------------------------------------------------------------------------------------------------------------------------------------------------------------------------------------------------------------------------------------------------------------------------------------------------------------------------------------------------------------------------------------------------------------------------------------------------------------------------------------------------------------------------------------------------------------------------------------------------------------------------------------------------------------------------------------------------------------------------------------------------------------------------------------------------------------------------------------------------------------------------------------------------------------------------------------------------------------------------------------------------------------------------------------------------------------------------------------------------------------------------------------------------------------------------------------------------------------------------------------------------------------------------------------------------------------------------------------------------------------------------------------------------------------------------------------------------------------------------------------------------------------------------------------------------------------------------------------------------------------------------------------------------------------------------------------------------------------------------------------------------------------------------------------------------------------------------------------------------------------------------------------------------------------------------------------------------------------------|-----------------------|
| 20-03-122-033-0000 | 4226 S CALUMET AVE | Owned by City - | RM-5 | 3 GRAND BOULEVARD | Partially Verified - | - |
| 20-09-202-016-0000 | 4725 S PRINCETON AVE | Owned by City - | RS-3 | 3 FULLER PARK | Unverified - | - |
| 20-10-117-008-0000 | 4927 S CALUMET AVE | Owned by City - | RM-5 | 3 GRAND BOULEVARD | Partially Verified - | - |
| 20-16-207-026-0000 | 5619 S LAFAYETTE AVE | Owned by City - | RS-3 | 3 WASHINGTON PARK | Partially Verified - | - |
| 20-09-319-019-0000 | 5347 S LOWE AVE | Owned by City - | RS-3 | 3 NEW CITY | Unverified - | _ |
| 20-16-202-087-0000 | 5656 S WELLS ST | Owned by City - | RS-3 | 3 ENGLEWOOD | Unverified - | _ |
| 20-10-202-087-0000 | 49 E 47TH ST | | B3-2 | 3 GRAND BOULEVARD | Unverified - | - |
| | | Owned by City - | | | | - |
| 20-03-304-020-0000 | 4349 S PRAIRIE AVE | Owned by City - | RM-5 | 3 GRAND BOULEVARD | Partially Verified - | - |
| 20-03-303-026-0000 | 221 E 43RD ST | Owned by City - | B3-3 | 3 GRAND BOULEVARD | Partially Verified - | - |
| 20-03-418-018-0000 | 4521 S ST LAWRENCE AVE | Owned by City - | RT-4 | 3 GRAND BOULEVARD | Partially Verified - | - |
| 20-03-104-005-0000 | 301 E PERSHING RD | Owned by City - | B3-3 | 3 GRAND BOULEVARD | Unverified - | - |
| 20-16-204-043-0000 | 5550 S LA SALLE ST | Owned by City - | RS-3 | 3 ENGLEWOOD | Unverified - | - |
| 20-10-111-014-0000 | 4853 S CALUMET AVE | Owned by City - | RM-5 | 3 GRAND BOULEVARD | Partially Verified - | - |
| 20-10-116-015-0000 | 4955 S PRAIRIE AVE | Owned by City - | RM-5 | 3 GRAND BOULEVARD | Partially Verified - | _ |
| 20-09-202-032-0000 | 4765 S PRINCETON AVE | Owned by City - | RS-3 | 3 FULLER PARK | Unverified - | _ |
| 20-04-416-005-0000 | 4441 S PRINCETON AVE | | RS-3 | 3 FULLER PARK | Unverified - | |
| | | Owned by City - | | | | - |
| 17-34-301-017-0000 | 3500 S MICHIGAN AVE | Owned by City - | PD 627 | 3 DOUGLAS | Unverified - | - |
| 20-10-300-038-0000 | 5110 S WABASH AVE | Owned by City - | RT-4 | 3 WASHINGTON PARK | Partially Verified - | - |
| 20-09-416-024-0000 | 5407 S SHIELDS AVE | Owned by City - | RS-3 | 3 FULLER PARK | Unverified - | - |
| 20-09-218-017-0000 | 5039 S SHIELDS AVE | Owned by City - | RS-3 | 3 FULLER PARK | Unverified - | - |
| 20-03-400-064-0000 | 4334 S VINCENNES AVE | Owned by City - | RM-5 | 3 GRAND BOULEVARD | Partially Verified - | - |
| 20-03-105-003-0000 | 3911 S CALUMET AVE | Owned by City - | RM-5 | 3 GRAND BOULEVARD | Partially Verified - | - |
| 20-10-312-016-0000 | 5353 S PRAIRIE AVE | Owned by City - | RM-5 | 3 WASHINGTON PARK | Partially Verified - | _ |
| 20-09-212-061-0000 | 4861 S PRINCETON AVE | Owned by City - | RS-3 | 3 FULLER PARK | Unverified - | _ |
| | | | | | | |
| 20-16-204-022-0000 | 5633 S WENTWORTH AVE | Owned by City - | B3-1 | 3 ENGLEWOOD | Unverified - | - |
| 20-03-222-019-0000 | 443 E 42ND PL | Owned by City - | RM-5 | 3 GRAND BOULEVARD | Partially Verified - | - |
| 20-03-315-006-0000 | 215 E 45TH ST | Owned by City - | RM-5 | 3 GRAND BOULEVARD | Partially Verified - | - |
| 20-10-200-025-0000 | 4746 S VINCENNES AVE | Owned by City - | RM-5 | 3 GRAND BOULEVARD | Unverified - | - |
| 20-10-314-014-0000 | 5400 S PRAIRIE AVE | Owned by City - | RM-5 | 3 WASHINGTON PARK | Partially Verified - | - |
| 20-10-306-028-0000 | 5231 S CALUMET AVE | Owned by City - | RM-5 | 3 WASHINGTON PARK | Partially Verified - | - |
| 20-16-206-040-0000 | 5639 S PERRY AVE | Owned by City - | RS-3 | 3 WASHINGTON PARK | Partially Verified - | _ |
| 20-04-443-020-0000 | 127 W 46TH PL | Owned by City - | M1-2 | 3 FULLER PARK | Partially Verified - | |
| | | | | | | |
| 20-10-304-047-0000 | 5236 S PRAIRIE AVE | Owned by City - | RM-5 | 3 WASHINGTON PARK | Partially Verified - | - |
| 20-04-417-003-0000 | 4435 S WELLS ST | Owned by City - | RS-3 | 3 FULLER PARK | Unverified - | - |
| 20-09-401-007-0000 | 313 W 51ST PL | Owned by City - | RS-3 | 3 FULLER PARK | Unverified - | - |
| 20-04-426-005-0000 | 209 W 45TH ST | Owned by City - | B3-1 | 3 FULLER PARK | Unverified - | - |
| 20-04-402-003-0000 | 251 W 43RD ST | Owned by City - | B3-1 | 3 FULLER PARK | Unverified - | - |
| 20-09-400-005-0000 | 315 W 51ST ST | Owned by City - | RS-3 | 3 FULLER PARK | Unverified - | _ |
| 17-34-310-101-0000 | 3648 S GILES AVE | Owned by City - | RM-5 | 3 DOUGLAS | Partially Verified - | _ |
| | | | | | | |
| 20-16-204-054-0000 | 5630 S LA SALLE ST | Owned by City - | RS-3 | 3 ENGLEWOOD | Unverified - | - |
| 20-03-418-013-0000 | 633 E 45TH ST | Owned by City - | RT-4 | 3 GRAND BOULEVARD | Partially Verified - | - |
| 20-03-418-045-0000 | 622 E 46TH ST | Owned by City - | RT-4 | 3 GRAND BOULEVARD | Partially Verified - | - |
| 20-03-418-024-0000 | 4539 S ST LAWRENCE AVE | Owned by City - | RT-4 | 3 GRAND BOULEVARD | Partially Verified - | - |
| 20-10-301-002-0000 | 5111 S WABASH AVE | Owned by City - | RT-4 | 3 WASHINGTON PARK | Partially Verified - | - |
| 20-04-222-021-0000 | 4210 S PRINCETON AVE | Owned by City - | PD 54 | 3 FULLER PARK | Partially Verified - | _ |
| 20-09-218-021-0000 | 5002 S PRINCETON AVE | Owned by City - | RS-3 | 3 FULLER PARK | Unverified - | _ |
| 20-10-316-003-0000 | 5413 S CALUMET AVE | Owned by City - | RS-3 | 3 WASHINGTON PARK | Partially Verified - | _ |
| 20-09-400-023-0000 | 5120 S PRINCETON AVE | Owned by City - | RS-3 | 3 FULLER PARK | Unverified - | |
| 20-10-117-009-0000 | 4929 S CALUMET AVE | Owned by City - | RM-5 | 3 GRAND BOULEVARD | Partially Verified - | _ |
| | | | | | | |
| 20-03-400-070-0000 | 4352 S VINCENNES AVE | Owned by City - | RM-5 | 3 GRAND BOULEVARD | Partially Verified - | - |
| | 4043 S INDIANA AVE | Owned by City - | | | | |
| 20-03-109-017-0000 | | | RM-5 | 3 GRAND BOULEVARD | Partially Verified - | - |
| 20-03-200-007-0000 | 3923 S DR MARTIN LUTHER KING JR DR | Owned by City - | RM-5 | 3 GRAND BOULEVARD | Partially Verified - | - |
| | | | | | | - |
| 20-03-200-007-0000 | 3923 S DR MARTIN LUTHER KING JR DR | Owned by City - | RM-5 | 3 GRAND BOULEVARD | Partially Verified - | - - - |
| 20-03-200-007-0000 20-09-318-041-0000 | 3923 S DR MARTIN LUTHER KING JR DR 5340 S LOWE AVE | Owned by City - Owned by City - | RM-5 RS-3 | 3 GRAND BOULEVARD 3 NEW CITY | Partially Verified - Partially Verified - | - - - - |
| 20-03-200-007-0000 20-09-318-041-0000 20-10-207-022-0000 | 3923 S DR MARTIN LUTHER KING JR DR 5340 S LOWE AVE 430 E 48TH PL | Owned by City - Owned by City - Owned by City - Owned by City - | RM-5 RS-3 RM-5 | 3 GRAND BOULEVARD 3 NEW CITY 3 GRAND BOULEVARD | Partially Verified - Partially Verified - Partially Verified - | - - - - |
| 20-03-200-007-0000 20-09-318-041-0000 20-10-207-022-0000 20-04-443-025-0000 | 3923 S DR MARTIN LUTHER KING JR DR 5340 S LOWE AVE 430 E 48TH PL 148 W SWANN ST | Owned by City - | RM-5 RS-3 RM-5 RS-3 | 3 GRAND BOULEVARD 3 NEW CITY 3 GRAND BOULEVARD 3 FULLER PARK | Partially Verified - Partially Verified - Partially Verified - Partially Verified - Unverified - | - - - - |
| 20-03-200-007-0000 20-09-318-041-0000 20-10-207-022-0000 20-04-443-025-0000 17-34-313-008-0000 | 3923 S DR MARTIN LUTHER KING JR DR 5340 S LOWE AVE 430 E 48TH PL 148 W SWANN ST 3706 S WABASH AVE | Owned by City - | RM-5 RS-3 RM-5 RS-3 RM-5 | 3 GRAND BOULEVARD 3 NEW CITY 3 GRAND BOULEVARD 3 FULLER PARK 3 DOUGLAS | Partially Verified - Partially Verified - Partially Verified - Partially Verified - Unverified - Partially Verified - | - - - - - |
| 20-03-200-007-0000 20-09-318-041-0000 20-10-207-022-0000 20-04-443-025-0000 17-34-313-008-0000 20-10-311-011-0000 | 3923 S DR MARTIN LUTHER KING JR DR 5340 S LOWE AVE 430 E 48TH PL 148 W SWANN ST 3706 S WABASH AVE 5337 S INDIANA AVE | Owned by City - | RM-5 RS-3 RM-5 RS-3 RM-5 RM-5 | 3 GRAND BOULEVARD 3 NEW CITY 3 GRAND BOULEVARD 3 FULLER PARK 3 DOUGLAS 3 WASHINGTON PARK | Partially Verified - Partially Verified - Partially Verified - Partially Verified - Unverified - Partially Verified - Partially Verified - Partially Verified - | - |
| 20-03-200-007-0000 20-09-318-041-0000 20-10-207-022-0000 20-04-443-025-0000 17-34-313-008-0000 20-10-311-011-0000 20-10-202-019-0000 20-03-409-007-0000 | 3923 S DR MARTIN LUTHER KING JR DR 5340 S LOWE AVE 430 E 48TH PL 148 W SWANN ST 3706 S WABASH AVE 5337 S INDIANA AVE 4738 S ST LAWRENCE AVE 4451 S VINCENNES AVE | Owned by City - | RM-5 RS-3 RM-5 RS-3 RM-5 RM-5 RM-5 | 3 GRAND BOULEVARD 3 NEW CITY 3 GRAND BOULEVARD 3 FULLER PARK 3 DOUGLAS 3 WASHINGTON PARK 3 GRAND BOULEVARD 3 GRAND BOULEVARD | Partially Verified - Partially Verified - Partially Verified - Partially Verified - Unverified - Partially Verified - Partially Verified - Partially Verified - Partially Verified - | - |
| 20-03-200-007-0000 20-09-318-041-0000 20-10-207-022-0000 20-04-443-025-0000 17-34-313-008-0000 20-10-311-011-0000 20-10-202-019-0000 20-03-409-007-0000 20-16-204-028-0000 | 3923 S DR MARTIN LUTHER KING JR DR 5340 S LOWE AVE 430 E 48TH PL 148 W SWANN ST 3706 S WABASH AVE 5337 S INDIANA AVE 4738 S ST LAWRENCE AVE 4451 S VINCENNES AVE 5645 S WENTWORTH AVE | Owned by City | RM-5 RS-3 RM-5 RS-3 RM-5 RM-5 RM-5 RM-5 RM-5 | 3 GRAND BOULEVARD 3 NEW CITY 3 GRAND BOULEVARD 3 FULLER PARK 3 DOUGLAS 3 WASHINGTON PARK 3 GRAND BOULEVARD 3 GRAND BOULEVARD 3 ENGLEWOOD | Partially Verified - Partially Verified - Partially Verified - Partially Verified - Unverified - Partially Verified - | - |
| 20-03-200-007-0000 20-09-318-041-0000 20-10-207-022-0000 20-04-443-025-0000 17-34-313-008-0000 20-10-311-011-0000 20-10-202-019-0000 20-03-409-007-0000 20-16-204-028-0000 20-10-305-047-0000 | 3923 S DR MARTIN LUTHER KING JR DR 5340 S LOWE AVE 430 E 48TH PL 148 W SWANN ST 3706 S WABASH AVE 5337 S INDIANA AVE 4738 S ST LAWRENCE AVE 4451 S VINCENNES AVE 5645 S WENTWORTH AVE 5246 S CALUMET AVE | Owned by City - | RM-5 RS-3 RM-5 RS-3 RM-5 RM-5 RM-5 RM-5 RM-5 B3-1 RM-5 | 3 GRAND BOULEVARD 3 NEW CITY 3 GRAND BOULEVARD 3 FULLER PARK 3 DOUGLAS 3 WASHINGTON PARK 3 GRAND BOULEVARD 3 GRAND BOULEVARD 3 ENGLEWOOD 3 WASHINGTON PARK | Partially Verified - | - |
| 20-03-200-007-0000 20-09-318-041-0000 20-10-207-022-0000 20-04-443-025-0000 17-34-313-008-0000 20-10-311-011-0000 20-10-202-019-0000 20-03-409-007-0000 20-16-204-028-0000 20-10-305-047-0000 17-33-415-008-0000 | 3923 S DR MARTIN LUTHER KING JR DR 5340 S LOWE AVE 430 E 48TH PL 148 W SWANN ST 3706 S WABASH AVE 5337 S INDIANA AVE 4738 S ST LAWRENCE AVE 4451 S VINCENNES AVE 5645 S WENTWORTH AVE 5246 S CALUMET AVE 3723 S LA SALLE ST | Owned by City - | RM-5 RS-3 RM-5 RS-3 RM-5 RM-5 RM-5 RM-5 RM-5 B3-1 RM-5 RT-4 | 3 GRAND BOULEVARD 3 NEW CITY 3 GRAND BOULEVARD 3 FULLER PARK 3 DOUGLAS 3 WASHINGTON PARK 3 GRAND BOULEVARD 3 GRAND BOULEVARD 3 ENGLEWOOD 3 WASHINGTON PARK 3 ARMOUR SQUARE | Partially Verified - Partially Verified - Partially Verified - Partially Verified - Unverified - Partially Verified - Unverified - Unverified - | - |
| 20-03-200-007-0000 20-09-318-041-0000 20-10-207-022-0000 20-04-443-025-0000 17-34-313-008-0000 20-10-311-011-0000 20-10-202-019-0000 20-03-409-007-0000 20-10-305-047-0000 20-10-305-047-0000 17-33-415-008-0000 20-09-414-032-0000 | 3923 S DR MARTIN LUTHER KING JR DR 5340 S LOWE AVE 430 E 48TH PL 148 W SWANN ST 3706 S WABASH AVE 5337 S INDIANA AVE 4738 S ST LAWEENCE AVE 4451 S VINCENNES AVE 5645 S WENTWORTH AVE 5246 S CALUMET AVE 3723 S LA SALLE ST 5404 S SHIELDS AVE | Owned by City | RM-5 RS-3 RM-5 RS-3 RM-5 RM-5 RM-5 RM-5 RM-5 RM-5 RM-5 RM-5 | 3 GRAND BOULEVARD 3 NEW CITY 3 GRAND BOULEVARD 3 FULLER PARK 3 DOUGLAS 3 WASHINGTON PARK 3 GRAND BOULEVARD 3 GRAND BOULEVARD 3 ENGLEWOOD 3 WASHINGTON PARK 3 ARMOUR SQUARE 3 FULLER PARK | Partially Verified - Partially Verified - Partially Verified - Partially Verified - Unverified - Partially Verified - Unverified - Partially Verified - Partially Verified - | - |
| 20-03-200-007-0000 20-09-318-041-0000 20-10-207-022-0000 20-04-443-025-0000 17-34-313-008-0000 20-10-311-011-0000 20-10-202-019-0000 20-03-409-007-0000 20-10-305-047-0000 17-33-415-008-0000 17-33-415-008-0000 20-09-414-032-0000 20-03-414-030-0000 | 3923 S DR MARTIN LUTHER KING JR DR 5340 S LOWE AVE 430 E 48TH PL 148 W SWANN ST 3706 S WABASH AVE 5337 S INDIANA AVE 4738 S ST LAWRENCE AVE 4451 S VINCENNES AVE 5645 S WENTWORTH AVE 5246 S CALUMET AVE 3723 S LA SALLE ST 5404 S SHIELDS AVE | Owned by City | RM-5 RS-3 RM-5 RS-3 RM-5 RM-5 RM-5 RM-5 B3-1 RM-5 RT-4 RS-3 RM-5 | 3 GRAND BOULEVARD 3 NEW CITY 3 GRAND BOULEVARD 3 FULLER PARK 3 DOUGLAS 3 WASHINGTON PARK 3 GRAND BOULEVARD 3 GRAND BOULEVARD 3 ENGLEWOOD 3 WASHINGTON PARK 3 ARMOUR SQUARE 3 FULLER PARK 3 GRAND BOULEVARD | Partially Verified - Partially Verified - Partially Verified - Partially Verified - Unverified - Partially Verified - | - |
| 20-03-200-007-0000 20-09-318-041-0000 20-10-207-022-0000 20-04-443-025-0000 17-34-313-008-0000 20-10-311-011-0000 20-10-202-019-0000 20-03-409-007-0000 20-10-305-047-0000 20-10-305-047-0000 17-33-415-008-0000 20-09-414-032-0000 | 3923 S DR MARTIN LUTHER KING JR DR 5340 S LOWE AVE 430 E 48TH PL 148 W SWANN ST 3706 S WABASH AVE 5337 S INDIANA AVE 4738 S ST LAWEENCE AVE 4451 S VINCENNES AVE 5645 S WENTWORTH AVE 5246 S CALUMET AVE 3723 S LA SALLE ST 5404 S SHIELDS AVE | Owned by City | RM-5 RS-3 RM-5 RS-3 RM-5 RM-5 RM-5 RM-5 RM-5 RM-5 RM-5 RM-5 | 3 GRAND BOULEVARD 3 NEW CITY 3 GRAND BOULEVARD 3 FULLER PARK 3 DOUGLAS 3 WASHINGTON PARK 3 GRAND BOULEVARD 3 GRAND BOULEVARD 3 ENGLEWOOD 3 WASHINGTON PARK 3 ARMOUR SQUARE 3 FULLER PARK | Partially Verified - Partially Verified - Partially Verified - Partially Verified - Unverified - Partially Verified - Unverified - Partially Verified - Partially Verified - | |
| 20-03-200-007-0000 20-09-318-041-0000 20-10-207-022-0000 20-04-443-025-0000 17-34-313-008-0000 20-10-311-011-0000 20-10-202-019-0000 20-03-409-007-0000 20-10-305-047-0000 17-33-415-008-0000 17-33-415-008-0000 20-09-414-032-0000 20-03-414-030-0000 | 3923 S DR MARTIN LUTHER KING JR DR 5340 S LOWE AVE 430 E 48TH PL 148 W SWANN ST 3706 S WABASH AVE 5337 S INDIANA AVE 4738 S ST LAWRENCE AVE 4451 S VINCENNES AVE 5645 S WENTWORTH AVE 5246 S CALUMET AVE 3723 S LA SALLE ST 5404 S SHIELDS AVE | Owned by City | RM-5 RS-3 RM-5 RS-3 RM-5 RM-5 RM-5 RM-5 B3-1 RM-5 RT-4 RS-3 RM-5 | 3 GRAND BOULEVARD 3 NEW CITY 3 GRAND BOULEVARD 3 FULLER PARK 3 DOUGLAS 3 WASHINGTON PARK 3 GRAND BOULEVARD 3 GRAND BOULEVARD 3 ENGLEWOOD 3 WASHINGTON PARK 3 ARMOUR SQUARE 3 FULLER PARK 3 GRAND BOULEVARD | Partially Verified - Partially Verified - Partially Verified - Partially Verified - Unverified - Partially Verified - | |
| 20-03-200-007-0000 20-09-318-041-0000 20-10-207-022-0000 20-04-443-025-0000 17-34-313-008-0000 20-10-311-011-0000 20-10-202-019-0000 20-10-305-047-0000 20-10-305-047-0000 17-33-415-008-0000 20-03-414-032-0000 20-03-414-032-0000 20-03-414-030-0000 20-10-108-014-00000 20-03-203-027-0000 | 3923 S DR MARTIN LUTHER KING JR DR 5340 S LOWE AVE 430 E 48TH PL 148 W SWANN ST 3706 S WABASH AVE 5337 S INDIANA AVE 4738 S ST LAWEENCE AVE 4451 S VINCENNES AVE 5645 S WENTWORTH AVE 5246 S CALUMET AVE 3723 S LA SALLE ST 5404 S SHIELDS AVE 4510 S VINCENNES AVE 4510 S VINCENNES AVE 4510 S VINCENNES AVE 4510 S VINCENNES AVE 4511 S LA SALLE ST 5404 S SHIELDS AVE 4516 S INDIANA AVE 521 E OAKWOOD BLVD | Owned by City | RM-5 RS-3 RM-5 RS-3 RM-5 RM-5 RM-5 RM-5 RM-5 RM-5 RT-4 RS-3 RM-5 RM-5 RM-5 | 3 GRAND BOULEVARD 3 NEW CITY 3 FULLER PARK 3 DOUGLAS 3 WASHINGTON PARK 3 GRAND BOULEVARD 3 GRAND BOULEVARD 3 GRAND BOULEVARD 3 WASHINGTON PARK 4 ARMOUR SQUARE 5 FULLER PARK 5 GRAND BOULEVARD 6 GRAND BOULEVARD 7 GRAND BOULEVARD | Partially Verified - Partially Verified - Partially Verified - Partially Verified - Unverified - Partially Verified - | |
| 20-03-200-007-0000 20-09-318-041-0000 20-10-207-022-0000 20-04-443-025-0000 17-34-313-008-0000 20-10-311-011-0000 20-10-202-019-0000 20-03-409-007-0000 20-10-305-047-0000 17-33-415-008-0000 20-09-414-032-0000 20-10-108-014-0000 20-10-108-014-0000 20-10-108-014-0000 20-10-305-027-0000 | 3923 S DR MARTIN LUTHER KING JR DR 5340 S LOWE AVE 430 E 48TH PL 148 W SWANN ST 3706 S WABASH AVE 5337 S INDIANA AVE 4738 S ST LAWRENCE AVE 4451 S VINCENNES AVE 5645 S WENTWORTH AVE 5246 S CALUMET AVE 3723 S LA SALLE ST 5404 S SHELDS AVE 4510 S VINCENNES AVE 4816 S INDIANA AVE 521 E OAKWOOD BLVD 3638 S WABASH AVE | Owned by City | RM-5 RS-3 RM-5 RS-3 RM-5 RM-5 RM-5 RM-5 RM-5 RM-5 RT-4 RS-3 RM-5 RM-5 RM-5 | 3 GRAND BOULEVARD 3 NEW CITY 3 GRAND BOULEVARD 3 FULLER PARK 3 DOUGLAS 3 WASHINGTON PARK 3 GRAND BOULEVARD 3 GRAND BOULEVARD 3 GRAND BOULEVARD 3 WASHINGTON PARK 3 ARMOUR SQUARE 3 FULLER PARK 3 GRAND BOULEVARD 3 GRAND BOULEVARD 3 GRAND BOULEVARD 3 GRAND BOULEVARD 3 DOUGLAS | Partially Verified - Unverified - Unverified - | |
| 20-03-200-007-0000 20-09-318-041-0000 20-10-207-022-0000 17-34-313-008-0000 20-10-311-011-0000 20-10-202-019-0000 20-03-409-007-0000 20-13-34-115-008-0000 20-10-305-047-0000 17-33-415-008-0000 20-03-414-032-0000 20-03-203-027-0000 21-33-203-027-0000 21-33-203-027-0000 21-33-203-027-0000 20-03-122-038-0000 | 3923 S DR MARTIN LUTHER KING JR DR 5340 S LOWE AVE 430 E 48TH PL 148 W SWANN ST 3706 S WABASH AVE 5337 S INDIANA AVE 4738 S ST LAWRENCE AVE 4451 S VINCENNES AVE 5645 S WENTWORTH AVE 5246 S CALUMET AVE 3723 S LA SALLE ST 5404 S SHIELDS AVE 4510 S VINCENNES AVE 4816 S INDIANA AVE 521 E OAKWOOD BLVD 3638 S WABASH AVE 4232 S CALUMET AVE | Owned by City | RM-5 RS-3 RM-5 RS-3 RM-5 RM-5 RM-5 B3-1 RM-5 RT-4 RS-3 RM-5 RM-5 RM-5 | 3 GRAND BOULEVARD 3 NEW CITY 3 GRAND BOULEVARD 3 FULLER PARK 3 DOUGLAS 3 WASHINGTON PARK 3 GRAND BOULEVARD 3 GRAND BOULEVARD 3 ENGLEWOOD 3 WASHINGTON PARK 3 ARMOUR SQUARE 3 FULLER PARK 3 GRAND BOULEVARD 3 DOUGLAS 3 OGRAND BOULEVARD | Partially Verified - | |
| 20-03-200-007-0000 20-09-318-041-0000 20-10-207-022-0000 20-04-443-025-0000 17-34-313-008-0000 20-10-311-011-0000 20-10-202-019-0000 20-03-409-007-0000 20-10-305-047-0000 17-33-415-008-0000 20-03-414-032-0000 20-03-414-032-0000 20-03-414-030-0000 20-03-414-030-0000 20-03-203-027-0000 17-34-306-026-0000 20-03-218-016-0000 20-03-218-016-0000 20-03-418-016-0000 | 3923 S DR MARTIN LUTHER KING JR DR 5340 S LOWE AVE 430 E 48TH PL 148 W SWANN ST 3706 S WABASH AVE 5337 S INDIANA AVE 4738 S ST LAWRENCE AVE 4451 S VINCENNES AVE 5645 S WENTWORTH AVE 5246 S CALLIMET AVE 3723 S LA SALLE ST 5404 S SHIELDS AVE 4510 S VINCENNES AVE 4510 S VINCENNES AVE 4510 S VINCENNES AVE 4510 S VINCENNES AVE 4510 S WINCENNES AVE 4525 S WABASH AVE 4222 S CALLIMET AVE 635 E 45TH ST | Owned by City | RM-5 RS-3 RM-5 RS-3 RM-5 RM-5 RM-5 RM-5 RM-5 RM-5 RM-5 RM-5 | 3 GRAND BOULEVARD 3 NEW CITY 3 GRAND BOULEVARD 3 FULLER PARK 3 DOUGLAS 3 WASHINGTON PARK 3 GRAND BOULEVARD 3 GRAND BOULEVARD 3 ENGLEWOOD 3 WASHINGTON PARK 4 ARMOUR SQUARE 5 FULLER PARK 5 GRAND BOULEVARD 6 GRAND BOULEVARD 7 GRAND BOULEVARD | Partially Verified - | |
| 20-03-200-007-0000 20-09-318-041-0000 20-10-207-022-0000 20-04-443-025-0000 17-34-313-008-0000 20-10-311-011-0000 20-10-202-019-0000 20-03-409-007-0000 20-13-34-15-008-0000 20-10-305-047-0000 17-33-415-008-0000 20-03-414-030-0000 20-10-108-014-0000 20-10-305-047-0000 17-34-306-026-0000 20-03-122-038-0000 20-03-122-038-0000 20-03-122-038-0000 20-03-122-038-0000 20-03-302-040-0000 | 3923 S DR MARTIN LUTHER KING JR DR 5340 S LOWE AVE 430 E 48TH PL 148 W SWANN ST 3706 S WABASH AVE 5337 S INDIANA AVE 4738 S ST LAWRENCE AVE 4451 S VINCENNES AVE 5645 S WENTWORTH AVE 5246 S CALUMET AVE 3723 S LA SALLE ST 5404 S SHELDS AVE 4510 S VINCENNES AVE 4816 S INDIANA AVE 521 E OAKWOOD BLVD 3638 S WABASH AVE 4232 S CALUMET AVE 635 E 45TH ST 5134 S LOWE AVE | Owned by City | RM-5 RS-3 RM-5 RS-3 RM-5 RM-5 RM-5 RM-5 RM-5 RT-4 RS-3 RM-5 RM-5 RM-5 RM-5 RM-5 | 3 GRAND BOULEVARD 3 NEW CITY 3 GRAND BOULEVARD 3 FULLER PARK 3 DOUGLAS 3 WASHINGTON PARK 3 GRAND BOULEVARD 3 GRAND BOULEVARD 3 GRAND BOULEVARD 3 WASHINGTON PARK 3 ARMOUR SQUARE 3 FULLER PARK 3 GRAND BOULEVARD 3 GRAND BOULEVARD 3 GRAND BOULEVARD 3 GRAND BOULEVARD 3 DOUGLAS 3 GRAND BOULEVARD 3 ROWNERS AND BOULEVARD 3 GRAND BOULEVARD 3 ROWNERS AND BOULEVARD | Partially Verified - Unverified - Unverified - | |
| 20-03-200-007-0000 20-09-318-041-0000 20-10-207-022-0000 17-34-313-008-0000 20-10-311-011-0000 20-10-202-019-0000 20-03-409-007-0000 20-13-3415-008-0000 20-13-3415-008-0000 20-13-3415-008-0000 20-03-414-032-0000 20-03-414-030-0000 20-03-203-027-0000 17-33-203-027-0000 20-03-418-018-018-018-018-018-018-018-018-018-0 | 3923 S DR MARTIN LUTHER KING JR DR 5340 S LOWE AVE 430 E 48TH PL 148 W SWANN ST 3706 S WABASH AVE 5337 S INDIANA AVE 4738 S ST LAWRENCE AVE 4451 S VINCENNES AVE 5645 S WENTWORTH AVE 5246 S CALUMET AVE 3723 S LA SALLE ST 5404 S SHIELDS AVE 4510 S VINCENNES AVE 4816 S INDIANA AVE 521 E OAKWOOD BLVD 3638 S WABASH AVE 4232 S CALUMET AVE 4323 S CALUMET AVE 534 S CALUMET AVE 535 S SALLE ST 5404 S STHELDS AVE 5512 S CALUMET AVE 5512 S CALUMET AVE 5512 S CALUMET AVE 5512 S SHIELDS AVE | Owned by City | RM-5 RS-3 RM-5 RS-3 RM-5 RM-5 RM-5 RM-5 RT-4 RS-3 RM-5 RM-5 RM-5 RM-5 RM-5 RM-5 | 3 GRAND BOULEVARD 3 NEW CITY 3 GRAND BOULEVARD 3 FULLER PARK 3 DOUGLAS 3 WASHINGTON PARK 3 GRAND BOULEVARD 3 GRAND BOULEVARD 3 ENGLEWOOD 3 WASHINGTON PARK 3 ARMOUR SQUARE 3 FULLER PARK 4 GRAND BOULEVARD 3 GRAND BOULEVARD 4 GRAND BOULEVARD 5 GRAND BOULEVARD 5 GRAND BOULEVARD 6 GRAND BOULEVARD 7 GRAND BOULEVARD 7 GRAND BOULEVARD 7 GRAND BOULEVARD 8 GRAND BOULEVARD 9 GRAND BOULEVARD | Partially Verified - Partially Verified - Partially Verified - Partially Verified - Unverified - Partially Verified - Unverified - Partially Verified - Partially Verified - Partially Verified - Partially Verified - Unverified - Unverified - Unverified - Unverified - Unverified - Unverified - | |
| 20-03-200-007-0000 20-09-318-041-0000 20-10-207-022-0000 20-04-443-025-0000 17-34-313-008-0000 20-10-311-011-0000 20-10-202-019-0000 20-10-305-047-0000 20-10-305-047-0000 17-33-415-008-0000 20-03-414-032-0000 20-03-414-032-0000 20-03-218-014-0000 20-03-218-014-0000 20-03-218-014-0000 20-03-218-014-0000 20-03-218-014-0000 20-03-218-014-0000 20-03-218-014-0000 20-03-218-014-0000 20-03-218-014-0000 20-03-218-014-0000 20-03-028-0000 20-10-117-003-0000 | 3923 S DR MARTIN LUTHER KING JR DR 5340 S LOWE AVE 430 E 48TH PL 148 W SWANN ST 3706 S WABASH AVE 5337 S INDIANA AVE 4738 S ST LAWRENCE AVE 4451 S VINCENNES AVE 5645 S WENTWORTH AVE 5246 S CALUMET AVE 3723 S LA SALLE ST 5404 S SHIELDS AVE 4510 S VINCENNES AVE 4513 S VINCENNES AVE 4514 S SUMBASH AVE 521 E OAKWOOD BLVD 3638 S WABASH AVE 4232 S CALUMET AVE 635 E 45TH ST 5134 S LOWE AVE 5542 S SHIELDS AVE | Owned by City | RM-5 RS-3 RM-5 RS-3 RM-5 RM-5 RM-5 B3-1 RM-5 RT-4 RS-3 RM-5 RM-5 RM-5 RM-5 RM-5 | 3 GRAND BOULEVARD 3 NEW CITY 3 GRAND BOULEVARD 3 FULLER PARK 3 DOUGLAS 3 WASHINGTON PARK 3 GRAND BOULEVARD 3 GRAND BOULEVARD 3 GRAND BOULEVARD 3 ENGLEWOOD 3 WASHINGTON PARK 4 ARMOUR SQUARE 5 FULLER PARK 5 GRAND BOULEVARD 6 GRAND BOULEVARD 7 GRAND BOULEVARD | Partially Verified - Unverified - Partially Verified - Unverified - Unverified - Unverified - Unverified - Unverified - Partially Verified - Partially Verified - Unverified - Partially Verified - | |
| 20-03-200-007-0000 20-09-318-041-0000 20-10-207-022-0000 20-04-443-025-0000 17-34-313-008-0000 20-10-311-011-0000 20-10-202-019-0000 20-13-349-007-0000 20-13-3415-008-0000 20-10-305-047-0000 17-33-415-008-0000 20-03-414-030-0000 20-10-108-014-0000 20-10-312-038-0000 20-03-122-038-0000 20-03-122-038-0000 20-03-122-038-0000 20-03-121-038-0000 20-10-108-01-0000 20-10-108-01-0000 20-108-01-0000 20-108-01-0000 20-108-01-0000 20-108-01-0000 20-108-01-0000 20-108-01-0000 | 3923 S DR MARTIN LUTHER KING JR DR 5340 S LOWE AVE 430 E 48TH PL 148 W SWANN ST 3706 S WABASH AVE 5337 S INDIANA AVE 4738 S ST LAWRENCE AVE 4451 S VINCENNES AVE 5645 S WENTWORTH AVE 5246 S CALUMET AVE 3723 S LA SALLE ST 5404 S SHELDS AVE 4510 S VINCENNES AVE 4816 S INDIANA AVE 521 E OAKWOOD BLVD 3638 S WABASH AVE 4232 S CALUMET AVE 5542 S SHIELDS AVE 4510 S CALUMET AVE 5542 S SHIELDS AVE 4907 S CALUMET AVE 4409 S CALUMET AVE | Owned by City | RM-5 RS-3 RM-5 RS-3 RM-5 RM-5 RM-5 RM-5 RM-5 RM-5 RM-5 RM-5 | 3 GRAND BOULEVARD 3 NEW CITY 3 FULLER PARK 3 DOUGLAS 3 WASHINGTON PARK 3 GRAND BOULEVARD 3 GRAND BOULEVARD 3 GRAND BOULEVARD 3 GRAND BOULEVARD 3 WASHINGTON PARK 3 ARMOUR SQUARE 4 FULLER PARK 3 GRAND BOULEVARD 3 REW CITY 3 ENGLEWOOD 3 GRAND BOULEVARD | Partially Verified - Unverified - Unverified - Unverified - Unverified - Partially Verified - | |
| 20-03-200-007-0000 20-09-318-041-0000 20-10-207-022-0000 20-04-443-025-0000 17-34-313-008-0000 20-10-311-011-0000 20-10-202-019-0000 20-10-305-047-0000 20-10-305-047-0000 17-33-415-008-0000 20-03-414-032-0000 20-03-414-032-0000 20-03-218-014-0000 20-03-218-014-0000 20-03-218-014-0000 20-03-218-014-0000 20-03-218-014-0000 20-03-218-014-0000 20-03-218-014-0000 20-03-218-014-0000 20-03-218-014-0000 20-03-218-014-0000 20-03-028-0000 20-10-117-003-0000 | 3923 S DR MARTIN LUTHER KING JR DR 5340 S LOWE AVE 430 E 48TH PL 148 W SWANN ST 3706 S WABASH AVE 5337 S INDIANA AVE 4738 S ST LAWRENCE AVE 4451 S VINCENNES AVE 5645 S WENTWORTH AVE 5246 S CALUMET AVE 3723 S LA SALLE ST 5404 S SHIELDS AVE 4510 S VINCENNES AVE 4513 S VINCENNES AVE 4514 S SUMBASH AVE 521 E OAKWOOD BLVD 3638 S WABASH AVE 4232 S CALUMET AVE 635 E 45TH ST 5134 S LOWE AVE 5542 S SHIELDS AVE | Owned by City | RM-5 RS-3 RM-5 RS-3 RM-5 RM-5 RM-5 B3-1 RM-5 RT-4 RS-3 RM-5 RM-5 RM-5 RM-5 RM-5 | 3 GRAND BOULEVARD 3 NEW CITY 3 GRAND BOULEVARD 3 FULLER PARK 3 DOUGLAS 3 WASHINGTON PARK 3 GRAND BOULEVARD 3 GRAND BOULEVARD 3 GRAND BOULEVARD 3 ENGLEWOOD 3 WASHINGTON PARK 4 ARMOUR SQUARE 5 FULLER PARK 5 GRAND BOULEVARD 6 GRAND BOULEVARD 7 GRAND BOULEVARD | Partially Verified - Unverified - Partially Verified - Unverified - Unverified - Unverified - Unverified - Unverified - Partially Verified - Partially Verified - Unverified - Partially Verified - | |
| 20-03-200-007-0000 20-09-318-041-0000 20-10-207-022-0000 20-04-443-025-0000 17-34-313-008-0000 20-10-311-011-0000 20-10-202-019-0000 20-13-349-007-0000 20-13-3415-008-0000 20-10-305-047-0000 17-33-415-008-0000 20-03-414-030-0000 20-10-108-014-0000 20-10-312-038-0000 20-03-122-038-0000 20-03-122-038-0000 20-03-122-038-0000 20-03-121-038-0000 20-10-108-01-0000 20-10-108-01-0000 20-108-01-0000 20-108-01-0000 20-108-01-0000 20-108-01-0000 20-108-01-0000 20-108-01-0000 | 3923 S DR MARTIN LUTHER KING JR DR 5340 S LOWE AVE 430 E 48TH PL 148 W SWANN ST 3706 S WABASH AVE 5337 S INDIANA AVE 4738 S ST LAWRENCE AVE 4451 S VINCENNES AVE 5645 S WENTWORTH AVE 5246 S CALUMET AVE 3723 S LA SALLE ST 5404 S SHELDS AVE 4510 S VINCENNES AVE 4816 S INDIANA AVE 521 E OAKWOOD BLVD 3638 S WABASH AVE 4232 S CALUMET AVE 5542 S SHIELDS AVE 4510 S CALUMET AVE 5542 S SHIELDS AVE 4907 S CALUMET AVE 4409 S CALUMET AVE | Owned by City | RM-5 RS-3 RM-5 RS-3 RM-5 RM-5 RM-5 RM-5 RM-5 RM-5 RM-5 RM-5 | 3 GRAND BOULEVARD 3 NEW CITY 3 FULLER PARK 3 DOUGLAS 3 WASHINGTON PARK 3 GRAND BOULEVARD 3 GRAND BOULEVARD 3 GRAND BOULEVARD 3 GRAND BOULEVARD 3 WASHINGTON PARK 3 ARMOUR SQUARE 4 FULLER PARK 3 GRAND BOULEVARD 3 REW CITY 3 ENGLEWOOD 3 GRAND BOULEVARD | Partially Verified - Unverified - Unverified - Unverified - Unverified - Partially Verified - | |
| 20-03-200-007-0000 20-09-318-041-0000 20-10-207-022-0000 20-04-443-025-0000 17-34-313-008-0000 20-10-311-011-0000 20-10-202-019-0000 20-10-305-047-0000 20-10-305-047-0000 20-10-305-047-0000 20-03-414-032-0000 20-03-414-032-0000 20-03-414-030-0000 20-03-418-014-0000 20-03-203-027-0000 17-34-306-026-0000 20-03-11-005-0000 20-03-311-005-0000 20-03-311-005-0000 20-03-311-005-0000 20-03-311-005-0000 20-03-311-005-0000 | 3923 S DR MARTIN LUTHER KING JR DR 5340 S LOWE AVE 430 E 48TH PL 148 W SWANN ST 3706 S WABASH AVE 5337 S INDIANA AVE 4738 S ST LAWRENCE AVE 4451 S VINCENNES AVE 5645 S WENTWORTH AVE 5246 S CALUMET AVE 3723 S LA SALLE ST 5404 S SHIELDS AVE 4510 S VINCENNES AVE 4515 S LOWE AVE 521 E OAKWOOD BLVD 3638 S WABASH AVE 4232 S CALUMET AVE 435 E 45TH ST 5134 S LOWE AVE 5542 S SHIELDS AVE 4907 S CALUMET AVE 4409 S CALUMET AVE 4505 S CALUMET AVE 4505 S CALUMET AVE 4505 S CALUMET AVE | Owned by City | RM-5 RS-3 RM-5 RS-3 RM-5 RM-5 RM-5 B3-1 RM-5 RT-4 RS-3 RM-5 RM-5 RM-5 RM-5 RM-5 RM-5 RM-5 RM-5 | 3 GRAND BOULEVARD 3 NEW CITY 3 GRAND BOULEVARD 3 FULLER PARK 3 DOUGLAS 3 WASHINGTON PARK 3 GRAND BOULEVARD 3 GRAND BOULEVARD 3 ENGLEWOOD 3 WASHINGTON PARK 3 GRAND BOULEVARD 3 FULLER PARK 3 GRAND BOULEVARD 3 FANGLEWOOD 3 GRAND BOULEVARD 3 GRAND BOULEVARD 3 FANGLEWOOD | Partially Verified - | |
| 20-03-200-007-0000 20-09-318-041-0000 20-10-207-022-0000 20-04-443-025-0000 17-34-313-008-0000 20-10-202-019-0000 20-03-409-007-0000 20-10-305-047-0000 17-33-415-008-0000 20-10-305-047-0000 17-33-415-008-0000 20-03-414-032-0000 20-10-108-014-0000 20-10-305-047-0000 17-34-306-026-0000 20-10-305-047-0000 17-34-306-026-0000 20-03-212-038-0000 20-03-213-038-0000 20-03-213-038-0000 20-03-213-038-0000 20-03-311-005-0000 20-03-311-005-0000 20-03-311-005-0000 20-03-311-005-0000 20-03-311-005-0000 20-03-311-005-0000 20-03-311-005-0000 20-03-311-005-0000 20-03-11-005-0000 20-03-11-005-0000 20-03-11-005-0000 20-03-11-005-0000 20-03-11-005-0000 20-03-11-005-0000 | 3923 S DR MARTIN LUTHER KING JR DR 5340 S LOWE AVE 430 E 48TH PL 148 W SWANN ST 3706 S WABASH AVE 5337 S INDIANA AVE 4738 S ST LAWRENCE AVE 4451 S VINCENNES AVE 5645 S WENTWORTH AVE 5246 S CALUMET AVE 3723 S LA SALLE ST 5404 S SHIELDS AVE 4510 S VINCENNES AVE 4510 S VINCENNES AVE 4816 S INDIANA AVE 521 E OAKWOOD BLVD 3638 S WABASH AVE 4232 S CALUMET AVE 5542 S SHIELDS AVE 4907 S CALUMET AVE 4907 S CALUMET AVE 4090 S CALUMET AVE 4550 S LA SALLE ST | Owned by City | RM-5 RS-3 RM-5 RS-3 RM-5 RM-5 RM-5 RM-5 RM-5 RM-5 RM-5 RM-5 | 3 GRAND BOULEVARD 3 NEW CITY 3 GRAND BOULEVARD 3 FULLER PARK 3 DOUGLAS 3 WASHINGTON PARK 3 GRAND BOULEVARD 3 GRAND BOULEVARD 3 GRAND BOULEVARD 3 WASHINGTON PARK 3 ARMOUR SQUARE 4 FULLER PARK 3 GRAND BOULEVARD 3 DUGLAS 3 GRAND BOULEVARD 3 FULLER PARK 3 GRAND BOULEVARD 3 GRAND BOULEVARD 3 FINLER PARK 3 GRAND BOULEVARD 3 ENGLEWOOD | Partially Verified - Unverified - Unverified - Unverified - Partially Verified - Unverified - | |
| 20-03-200-007-0000 20-09-318-041-0000 20-10-207-022-0000 20-04-443-025-0000 17-34-313-008-0000 20-10-311-011-0000 20-10-202-019-0000 20-10-202-019-0000 20-10-305-047-0000 20-10-305-047-0000 20-303-414-030-0000 20-03-414-032-0000 20-03-414-032-0000 20-03-414-030-0000 20-03-203-027-0000 17-34-306-026-0000 20-03-203-027-0000 17-34-306-026-0000 20-03-118-018-0000 20-03-118-018-0000 20-03-118-018-0000 20-03-118-028-0000 20-03-118-028-0000 20-03-118-028-0000 20-03-118-028-0000 20-03-118-028-0000 20-03-118-028-0000 20-03-118-028-0000 20-03-118-028-0000 20-03-118-028-0000 20-03-118-028-0000 20-03-118-028-0000 20-03-118-028-0000 20-03-144-053-0000 | 3923 S DR MARTIN LUTHER KING JR DR 5340 S LOWE AVE 430 E 48TH PL 148 W SWANN ST 3706 S WABASH AVE 5337 S INDIANA AVE 4738 S ST LAWRENCE AVE 4451 S VINCENNES AVE 5645 S WENTWORTH AVE 5246 S CALUMET AVE 3723 S LA SALLE ST 5404 S SHIELDS AVE 4510 S VINCENNES AVE 4515 S VINCENNES AVE 4516 S INDIANA AVE 521 E OAKWOOD BLVD 3638 S WABASH AVE 4232 S CALUMET AVE 4325 S CALUMET AVE 4907 S CALUMET AVE 4907 S CALUMET AVE 4907 S CALUMET AVE 4505 S VABASH AVE 5550 S CALUMET AVE 5550 S LA SALLE ST 5426 S SHIELDS AVE | Owned by City | RM-5 RS-3 RM-5 RS-3 RM-5 RM-5 RM-5 B3-1 RM-5 RT-4 RS-3 RM-5 RM-5 RM-5 RM-5 RM-5 RM-5 RM-5 RM-5 | 3 GRAND BOULEVARD 3 NEW CITY 3 GRAND BOULEVARD 3 FULLER PARK 3 DOUGLAS 3 WASHINGTON PARK 3 GRAND BOULEVARD 3 GRAND BOULEVARD 3 ENGLEWOOD 3 WASHINGTON PARK 3 GRAND BOULEVARD 3 FULLER PARK 3 GRAND BOULEVARD 4 ENGLEWOOD 5 GRAND BOULEVARD 5 FULLER PARK 6 GRAND BOULEVARD 7 FULLER PARK 7 GRAND BOULEVARD 8 GRAND BOULEVARD 9 FULLER PARK 9 GRAND BOULEVARD 9 FULLER PARK 1 GRAND BOULEVARD 1 FULLER PARK | Partially Verified - | |
| 20-03-200-007-0000 20-09-318-041-0000 20-10-207-022-0000 20-04-443-025-0000 17-34-313-008-0000 20-10-311-011-0000 20-10-202-019-0000 20-13-409-007-0000 20-13-409-007-0000 20-13-305-047-0000 17-33-415-008-0000 20-03-414-032-0000 20-03-218-014-0000 20-03-203-203-0000 20-03-218-014-0000 20-03-203-203-0000 20-03-218-014-0000 20-03-203-203-0000 20-03-218-014-0000 20-03-218-014-0000 20-03-218-014-0000 20-03-218-014-0000 20-03-218-014-0000 20-03-218-014-0000 20-03-218-014-0000 20-03-218-014-0000 20-03-218-014-0000 20-03-218-014-0000 20-03-218-014-0000 20-03-218-014-0000 20-03-218-014-0000 20-03-218-014-0000 20-03-218-014-0000 20-03-218-014-0000 | 3923 S DR MARTIN LUTHER KING JR DR 5340 S LOWE AVE 430 E 48TH PL 148 W SWANN ST 3706 S WABASH AVE 5337 S INDIANA AVE 4738 S ST LAWRENCE AVE 4451 S VINCENNES AVE 5645 S WENTWORTH AVE 5246 S CALUMET AVE 3723 S LA SALLE ST 5404 S SHELDS AVE 4510 S VINCENNES AVE 4816 S INDIANA AVE 4510 S VINCENNES AVE 4816 S INDIANA AVE 4232 S CALUMET AVE 4323 S CALUMET AVE 4336 S WABASH AVE 4232 S CALUMET AVE 4336 S SHELDS AVE 4497 S CALUMET AVE 4590 S CALUMET AVE 5490 S CALUMET AVE 5490 S CALUMET AVE 5490 S CALUMET AVE 5590 S CALUMET AVE 5590 S LA SALLE ST 5426 S SHELDS AVE | Owned by City | RM-5 RS-3 RM-5 RS-3 RM-5 RM-5 RM-5 RM-5 RM-5 RM-5 RM-5 RM-5 | 3 GRAND BOULEVARD 3 NEW CITY 3 GRAND BOULEVARD 3 FULLER PARK 3 DOUGLAS 3 WASHINGTON PARK 3 GRAND BOULEVARD 3 FULLER PARK 3 GRAND BOULEVARD 3 FULLER PARK 4 FULLER PARK 4 FULLER PARK 5 FULLER PARK 5 FULLER PARK | Partially Verified - Unverified - Unverified - Unverified - Partially Verified - | |
| 20-03-200-007-0000 20-09-318-041-0000 20-10-207-022-0000 20-04-443-025-0000 17-34-313-008-0000 20-10-202-019-0000 20-03-409-007-0000 20-10-305-047-0000 17-33-415-008-0000 20-10-305-047-0000 17-33-415-008-0000 20-03-414-032-0000 20-10-108-014-0000 20-10-305-047-0000 17-34-306-026-0000 20-10-305-047-0000 17-34-306-026-0000 20-10-31-20-30-20-30-20-30-20-30-20-30-20-30-20-30-20-30-20-30-20-30-20-30-20-30-20-30-20-30-20-30-20-30-20-30-20-30-20-30-20-30-20-30-20-30-20-30-20-30-20-30-20-30-20-30-20-30-20-30-20-30-20-30-20-30-20-30-20-30-20-30-20-30-20-30-20-30-20-30-20-30-20-30-20-30-20-30-20-30-20-30-20-30-20-30-20-30-20-30-20-30-20-30-20-30-20-30-20-30-20-30-20-30-20-30-20-30-20-30-20-30-20-30-20-30-20-30-20-30-20-30-20-30-20-30-20-30-20-30-20-30-20-30-20-30-20-30-20-30-20-30-20-30-20-30-20-30-20-30-20-30-20-30-20-30-20-30-20-30-20-30-20-30-20-30-20-30-20-30-20-30-20-30-20-30-20-30-20-30-20-30-20-30-20-30-20-30-20-30-20-30-20-30-20-30-20-30-20-30-20-30-20-30-20-30-20-30-20-30-20-30-20-30-20-30-20-30-20-30-20-30-20-30-20-30-20-30-20-30-20-30-20-30-20-30-20-30-20-30-20-30-20-30-20-30-20-30-20-30-20-30-20-30-20-30-20-30-20-30-20-30-20-30-20-30-20-30-20-30-20-30-20-30-20-30-20-30-20-30-20-30-20-30-20-30-20-30-20-30-20-30-20-30-20-30-20-30-20-30-20-30-20-30-20-30-20-30-20-30-20-30-20-30-20-30-20-30-20-30-20-30-20-30-20-30-20-30-20-30-20-30-20-30-20-30-20-30-20-30-20-30-20-30-20-30-20-30-20-30-20-30-20-30-20-30-20-30-20-30-20-30-20-30-20-30-20-30-20-30-20-30-20-30-20-30-20-30-20-30-20-30-20-30-20-30-20-30-20-30-20-30-20-30-20-30-20-30-20-30-20-30-20-30-20-30-20-30-20-30-20-30-20-30-20-30-20-30-20-30-20-30-20-30-20-30-20-30-20-30-20-30-20-30-20-30-20-30-20-30-20-30-20-30-20-30-20-30-20-30-20-30-20-30-20-30-20-30-20-30-20-30-20-30-20-30-20-30-20-30-20-30-20-30-20-30-20-30-20-30-20-30-20-30-20-30-20-30-20-30-20-30-20-30-20-30-20-30-20-30-20-30-20-30-20-30-20-30-20-30-20-30-20-30-20-30-20-30-20-30-20-30-20-30-20-30-20-30-20-30-20-30-20-30-20-30-20-30-20-30-20-30-20-30-20-30-20-30-20-30-20-30-20-30-20-30-20-30-20-30-20-30-20-3 | 3923 S DR MARTIN LUTHER KING JR DR 5340 S LOWE AVE 430 E 48TH PL 148 W SWANN ST 3706 S WABASH AVE 5337 S INDIANA AVE 4738 S ST LAWRENCE AVE 4451 S VINCENNES AVE 5645 S WENTWORTH AVE 5246 S CALUMET AVE 3723 S LA SALLE ST 5404 S SHIELDS AVE 4510 S VINCENNES AVE 4510 S VINCENNES AVE 4510 S VINCENNES AVE 4316 S INDIANA AVE 521 E OAKWOOD BLVD 3638 S WABASH AVE 4232 S CALUMET AVE 535 S 45TH ST 5134 S LOWE AVE 4907 S CALUMET AVE 4907 S CALUMET AVE 4409 S CALUMET AVE 4550 S LA SALLE ST 5426 S SHIELDS AVE 4509 S CAS SHIELDS AVE 4509 S CAS SHIELDS AVE 4509 S CAS SHIELDS AVE 550 S LA SALLE ST 5426 S SHIELDS AVE 5500 S LA SALLE ST 5426 S SHIELDS AVE 5500 S LA SALLE ST 5426 S SHIELDS AVE | Owned by City | RM-5 RS-3 RM-5 RS-3 RM-5 RM-5 RM-5 RM-5 RM-5 RM-5 RM-5 RM-5 | 3 GRAND BOULEVARD 3 NEW CITY 3 GRAND BOULEVARD 3 FULLER PARK 3 DOUGLAS 3 WASHINGTON PARK 3 GRAND BOULEVARD 3 GRAND BOULEVARD 3 GRAND BOULEVARD 3 WASHINGTON PARK 3 ARMOUR SQUARE 3 GRAND BOULEVARD 3 FULLER PARK 3 GRAND BOULEVARD 3 FULLER PARK 3 GRAND BOULEVARD 4 FULLER PARK 5 FULLER PARK 5 GRAND BOULEVARD | Partially Verified - Partially | |
| 20-03-200-007-0000 20-09-318-041-0000 20-10-207-022-0000 20-04-443-025-0000 17-34-313-008-0000 20-10-311-011-0000 20-10-202-019-0000 20-10-305-047-0000 20-10-305-047-0000 20-10-305-047-0000 20-33-414-032-0000 20-33-414-032-0000 20-33-414-032-0000 20-33-414-032-0000 20-33-414-032-0000 20-33-414-030-0000 20-33-414-030-0000 20-303-027-0000 17-34-306-026-0000 20-303-118-028-0000 20-303-118-038-0000 20-303-118-038-0000 20-303-118-038-0000 20-303-118-038-0000 20-303-118-038-0000 20-303-118-038-0000 20-303-118-038-0000 20-303-118-038-0000 20-303-118-038-0000 20-303-118-038-0000 20-303-118-038-0000 20-303-118-038-0000 20-303-118-038-0000 20-303-118-038-0000 20-303-118-038-0000 20-303-118-038-0000 20-303-118-038-0000 20-303-118-038-0000 20-303-118-038-0000 20-303-118-038-0000 20-303-118-038-0000 20-303-118-088-00000 20-303-118-088-00000 20-303-118-088-00000 20-303-118-088-00000 20-303-118-088-00000 20-303-118-088-00000 20-303-118-088-00000 20-303-118-088-00000 20-303-118-088-00000 20-303-118-088-00000 20-303-118-088-00000 20-303-118-088-00000 20-303-118-088-00000 20-303-118-088-00000 20-303-118-088-00000 20-303-118-088-00000 20-303-118-088-00000 20-303-118-088-00000 | 3923 S DR MARTIN LUTHER KING JR DR 5340 S LOWE AVE 430 E 48TH PL 148 W SWANN ST 3706 S WABASH AVE 5337 S INDIANA AVE 4738 S ST LAWEENCE AVE 4451 S VINCENNES AVE 5645 S WENTWORTH AVE 5246 S CALUMET AVE 3723 S LA SALLE ST 5404 S SHIELDS AVE 4510 S VINCENNES AVE 4516 IS INDIANA AVE 521 E OAKWOOD BLVD 3638 S WABASH AVE 4223 S CALUMET AVE 4325 S CALUMET AVE 4097 S CALUMET AVE 4409 S CALUMET AVE 4409 S CALUMET AVE 4505 S W ABASH AVE 5500 S LA SALLE ST 5426 S SHIELDS AVE 5300 S PRINCETON AVE 5300 S PRINCETON AVE 4001 S CALUMET AVE | Owned by City | RM-5 RS-3 RM-5 RS-3 RM-5 RM-5 RM-5 B3-1 RM-5 RM-5 RM-5 RM-5 RM-5 RM-5 RM-5 RM-5 | 3 GRAND BOULEVARD 3 NEW CITY 3 GRAND BOULEVARD 3 FULLER PARK 3 DOUGLAS 3 WASHINGTON PARK 3 GRAND BOULEVARD 3 GRAND BOULEVARD 3 GRAND BOULEVARD 3 WASHINGTON PARK 4 ARMOUR SQUARE 4 FULLER PARK 5 GRAND BOULEVARD 5 GRAND BOULEVARD 6 GRAND BOULEVARD 7 FULLER PARK 7 GRAND BOULEVARD 7 FULLER PARK 7 FULLER PARK 7 GRAND BOULEVARD 7 GRAND BOULEVARD 7 FULLER PARK 7 GRAND BOULEVARD | Partially Verified - | |
| 20-03-200-007-0000 20-09-318-041-0000 20-10-207-022-0000 20-04-443-025-0000 17-34-313-008-0000 20-10-202-019-0000 20-03-409-007-0000 20-10-305-047-0000 17-33-415-008-0000 20-10-305-047-0000 17-33-415-008-0000 20-03-414-032-0000 20-10-108-014-0000 20-10-305-047-0000 17-34-306-026-0000 20-10-305-047-0000 17-34-306-026-0000 20-10-31-20-30-20-30-20-30-20-30-20-30-20-30-20-30-20-30-20-30-20-30-20-30-20-30-20-30-20-30-20-30-20-30-20-30-20-30-20-30-20-30-20-30-20-30-20-30-20-30-20-30-20-30-20-30-20-30-20-30-20-30-20-30-20-30-20-30-20-30-20-30-20-30-20-30-20-30-20-30-20-30-20-30-20-30-20-30-20-30-20-30-20-30-20-30-20-30-20-30-20-30-20-30-20-30-20-30-20-30-20-30-20-30-20-30-20-30-20-30-20-30-20-30-20-30-20-30-20-30-20-30-20-30-20-30-20-30-20-30-20-30-20-30-20-30-20-30-20-30-20-30-20-30-20-30-20-30-20-30-20-30-20-30-20-30-20-30-20-30-20-30-20-30-20-30-20-30-20-30-20-30-20-30-20-30-20-30-20-30-20-30-20-30-20-30-20-30-20-30-20-30-20-30-20-30-20-30-20-30-20-30-20-30-20-30-20-30-20-30-20-30-20-30-20-30-20-30-20-30-20-30-20-30-20-30-20-30-20-30-20-30-20-30-20-30-20-30-20-30-20-30-20-30-20-30-20-30-20-30-20-30-20-30-20-30-20-30-20-30-20-30-20-30-20-30-20-30-20-30-20-30-20-30-20-30-20-30-20-30-20-30-20-30-20-30-20-30-20-30-20-30-20-30-20-30-20-30-20-30-20-30-20-30-20-30-20-30-20-30-20-30-20-30-20-30-20-30-20-30-20-30-20-30-20-30-20-30-20-30-20-30-20-30-20-30-20-30-20-30-20-30-20-30-20-30-20-30-20-30-20-30-20-30-20-30-20-30-20-30-20-30-20-30-20-30-20-30-20-30-20-30-20-30-20-30-20-30-20-30-20-30-20-30-20-30-20-30-20-30-20-30-20-30-20-30-20-30-20-30-20-30-20-30-20-30-20-30-20-30-20-30-20-30-20-30-20-30-20-30-20-30-20-30-20-30-20-30-20-30-20-30-20-30-20-30-20-30-20-30-20-30-20-30-20-30-20-30-20-30-20-30-20-30-20-30-20-30-20-30-20-30-20-30-20-30-20-30-20-30-20-30-20-30-20-30-20-30-20-30-20-30-20-30-20-30-20-30-20-30-20-30-20-30-20-30-20-30-20-30-20-30-20-30-20-30-20-30-20-30-20-30-20-30-20-30-20-30-20-30-20-30-20-30-20-30-20-30-20-30-20-30-20-30-20-30-20-30-20-30-20-30-20-30-20-30-20-30-20-30-20-30-20-30-20-30-20-30-20-30-20-30-20-3 | 3923 S DR MARTIN LUTHER KING JR DR 5340 S LOWE AVE 430 E 48TH PL 148 W SWANN ST 3706 S WABASH AVE 5337 S INDIANA AVE 4738 S ST LAWRENCE AVE 4451 S VINCENNES AVE 5645 S WENTWORTH AVE 5246 S CALUMET AVE 3723 S LA SALLE ST 5404 S SHIELDS AVE 4510 S VINCENNES AVE 4510 S VINCENNES AVE 4510 S VINCENNES AVE 4316 S INDIANA AVE 521 E OAKWOOD BLVD 3638 S WABASH AVE 4232 S CALUMET AVE 535 S 45TH ST 5134 S LOWE AVE 4907 S CALUMET AVE 4907 S CALUMET AVE 4409 S CALUMET AVE 4550 S LA SALLE ST 5426 S SHIELDS AVE 4509 S CAS SHIELDS AVE 4509 S CAS SHIELDS AVE 4509 S CAS SHIELDS AVE 550 S LA SALLE ST 5426 S SHIELDS AVE 5500 S LA SALLE ST 5426 S SHIELDS AVE 5500 S LA SALLE ST 5426 S SHIELDS AVE | Owned by City | RM-5 RS-3 RM-5 RS-3 RM-5 RM-5 RM-5 RM-5 RM-5 RM-5 RM-5 RM-5 | 3 GRAND BOULEVARD 3 NEW CITY 3 GRAND BOULEVARD 3 FULLER PARK 3 DOUGLAS 3 WASHINGTON PARK 3 GRAND BOULEVARD 3 GRAND BOULEVARD 3 GRAND BOULEVARD 3 WASHINGTON PARK 3 ARMOUR SQUARE 3 GRAND BOULEVARD 3 FULLER PARK 3 GRAND BOULEVARD 3 FULLER PARK 3 GRAND BOULEVARD 4 FULLER PARK 5 FULLER PARK 5 GRAND BOULEVARD | Partially Verified - Partially | |
| 20-03-200-007-0000 20-09-318-041-0000 20-10-207-022-0000 20-04-443-025-0000 17-34-313-008-0000 20-10-311-011-0000 20-10-202-019-0000 20-10-305-047-0000 20-10-305-047-0000 20-10-305-047-0000 20-33-414-032-0000 20-33-414-032-0000 20-33-414-032-0000 20-33-414-032-0000 20-33-414-032-0000 20-33-414-030-0000 20-33-414-030-0000 20-303-027-0000 17-34-306-026-0000 20-303-118-028-0000 20-303-118-038-0000 20-303-118-038-0000 20-303-118-038-0000 20-303-118-038-0000 20-303-118-038-0000 20-303-118-038-0000 20-303-118-038-0000 20-303-118-038-0000 20-303-118-038-0000 20-303-118-038-0000 20-303-118-038-0000 20-303-118-038-0000 20-303-118-038-0000 20-303-118-038-0000 20-303-118-038-0000 20-303-118-038-0000 20-303-118-038-0000 20-303-118-038-0000 20-303-118-038-0000 20-303-118-038-0000 20-303-118-038-0000 20-303-118-088-00000 20-303-118-088-00000 20-303-118-088-00000 20-303-118-088-00000 20-303-118-088-00000 20-303-118-088-00000 20-303-118-088-00000 20-303-118-088-00000 20-303-118-088-00000 20-303-118-088-00000 20-303-118-088-00000 20-303-118-088-00000 20-303-118-088-00000 20-303-118-088-00000 20-303-118-088-00000 20-303-118-088-00000 20-303-118-088-00000 20-303-118-088-00000 | 3923 S DR MARTIN LUTHER KING JR DR 5340 S LOWE AVE 430 E 48TH PL 148 W SWANN ST 3706 S WABASH AVE 5337 S INDIANA AVE 4738 S ST LAWEENCE AVE 4451 S VINCENNES AVE 5645 S WENTWORTH AVE 5246 S CALUMET AVE 3723 S LA SALLE ST 5404 S SHIELDS AVE 4510 S VINCENNES AVE 4516 IS INDIANA AVE 521 E OAKWOOD BLVD 3638 S WABASH AVE 4223 S CALUMET AVE 4325 S CALUMET AVE 4097 S CALUMET AVE 4409 S CALUMET AVE 4409 S CALUMET AVE 4505 S W ABASH AVE 5500 S LA SALLE ST 5426 S SHIELDS AVE 5300 S PRINCETON AVE 5300 S PRINCETON AVE 4001 S CALUMET AVE | Owned by City | RM-5 RS-3 RM-5 RS-3 RM-5 RM-5 RM-5 B3-1 RM-5 RM-5 RM-5 RM-5 RM-5 RM-5 RM-5 RM-5 | 3 GRAND BOULEVARD 3 NEW CITY 3 GRAND BOULEVARD 3 FULLER PARK 3 DOUGLAS 3 WASHINGTON PARK 3 GRAND BOULEVARD 3 GRAND BOULEVARD 3 GRAND BOULEVARD 3 WASHINGTON PARK 4 ARMOUR SQUARE 4 FULLER PARK 5 GRAND BOULEVARD 5 GRAND BOULEVARD 6 GRAND BOULEVARD 7 FULLER PARK 7 GRAND BOULEVARD 7 FULLER PARK 7 FULLER PARK 7 GRAND BOULEVARD 7 GRAND BOULEVARD 7 FULLER PARK 7 GRAND BOULEVARD | Partially Verified - | |
| 20-03-200-007-0000 20-09-318-041-0000 20-10-207-022-0000 20-04-443-025-0000 17-34-313-008-0000 20-10-310-11-011-0000 20-10-202-019-0000 20-03-409-007-0000 20-10-305-047-0000 17-33-415-008-0000 20-03-414-032-0000 20-03-414-032-0000 20-03-210-03-203-020-0000 17-34-306-026-0000 20-03-212-038-0000 20-03-212-038-0000 20-03-213-038-0000 20-03-213-038-0000 20-03-213-038-0000 20-03-213-038-0000 20-03-213-038-0000 20-03-213-038-0000 20-03-311-038-0000 20-03-311-038-0000 20-03-311-038-0000 20-03-311-038-0000 20-03-311-038-0000 20-03-311-038-0000 20-03-311-038-0000 20-03-311-038-0000 20-03-318-038-0000 20-03-318-038-0000 20-03-318-038-0000 20-03-318-038-0000 20-03-318-038-0000 20-03-318-038-0000 20-03-318-038-0000 20-03-318-038-0000 20-03-318-038-0000 20-03-318-038-00000 20-03-318-06-029-0000 20-03-318-06-029-0000 20-03-318-08-029-0000 20-03-318-08-00000 20-03-31-06-029-00000 20-03-31-06-029-0000 20-03-31-06-029-00000 20-03-31-06-029-00000 20-03-31-06-029-00000 20-03-31-06-029-00000 20-03-31-06-029-00000 20-03-31-06-029-00000 20-03-31-06-029-00000 20-03-31-06-029-00000 20-03-31-06-029-00000 20-03-31-06-029-00000 20-03-31-06-029-00000 20-03-31-06-029-00000 20-03-31-06-029-00000 20-03-31-06-029-00000 20-03-31-06-029-00000 | 3923 S DR MARTIN LUTHER KING JR DR 5340 S LOWE AVE 430 E 48TH PL 148 W SWANN ST 3706 S WABASH AVE 5337 S INDIANA AVE 4738 S ST LAWRENCE AVE 4451 S VINCENNES AVE 5645 S WENTWORTH AVE 5246 S CALUMET AVE 3723 S LA SALLE ST 5404 S SHIELDS AVE 4510 S VINCENNES AVE 4510 S VINCENNES AVE 4510 S VINCENNES AVE 4510 S VINCENNES AVE 4816 S INDIANA AVE 521 E OAKWOOD BLVD 3638 S WABASH AVE 4232 S CALUMET AVE 535 S SHIELDS AVE 4097 S CALUMET AVE 5542 S SHIELDS AVE 4409 S CALUMET AVE 5554 S SHIELDS AVE 4409 S CALUMET AVE 5550 S LA SALLE ST 5426 S SHIELDS AVE 5500 S PRINCETON AVE 4201 S CALUMET AVE 4355 W ATH ST 5426 S WHENDS AVE 5426 S WABASH AVE 4465 WABASH AVE 4261 S CALUMET AVE 4368 S CHAMPLAN AVE 4488 S CHAMPLAN AVE 4488 S CHAMPLAN AVE 4484 S S AWAPLAN AVE 4484 S S CHAMPLAN AVE 4484 S CHAMPLAN AVE 4487 S STATE ST | Owned by City | RM-5 RS-3 RM-5 RS-3 RM-5 RM-5 RM-5 RM-5 RM-5 RM-5 RM-5 RM-5 | 3 GRAND BOULEVARD 3 NEW CITY 3 FULLER PARK 3 DOUGLAS 3 WASHINGTON PARK 3 GRAND BOULEVARD | Partially Verified - Partially | |
| 20-03-200-007-0000 20-09-318-041-0000 20-10-207-022-0000 20-04-443-025-0000 17-34-313-008-0000 20-10-311-011-0000 20-10-202-019-0000 20-10-305-047-0000 20-10-305-047-0000 20-33-414-032-0000 20-33-414-032-0000 20-33-414-032-0000 20-33-414-032-0000 20-33-414-032-0000 20-33-414-030-0000 20-33-414-030-0000 20-33-311-005-0000 20-33-31-005-0000 20-33-311-005-0000 20-33-311-005-0000 20-33-311-005-0000 20-03-118-028-0000 20-03-118-028-0000 20-03-118-028-0000 20-03-118-028-0000 20-03-118-03-0000 20-03-118-03-0000 20-03-118-03-0000 20-03-118-03-0000 20-03-118-03-0000 20-03-118-03-0000 20-03-118-03-0000 20-03-118-03-0000 20-03-118-03-0000 20-03-118-03-0000 20-03-118-03-0000 20-03-118-03-0000 20-03-118-03-0000 20-03-118-03-0000 20-03-118-03-0000 20-03-118-03-0000 20-03-118-03-0000 20-03-118-03-0000 20-03-118-04-05-0000 20-03-118-04-05-0000 20-03-118-04-05-0000 20-03-118-04-05-0000 20-03-118-04-0000 20-03-118-04-0000 | 3923 S DR MARTIN LUTHER KING JR DR 5340 S LOWE AVE 430 E 48TH PL 148 W SWANN ST 3706 S WABASH AVE 5337 S INDIANA AVE 4738 S ST LAWRENCE AVE 4451 S VINCENNES AVE 5645 S WENTWORTH AVE 5246 S CALUMET AVE 3723 S LA SALLE ST 5404 S SHIELDS AVE 4510 S VINCENNES AVE 4516 IS INDIANA AVE 521 E OAKWOOD BLVD 3638 S WABASH AVE 4232 S CALUMET AVE 4325 S CALUMET AVE 409 S CALUMET AVE 5505 S LA SALLE ST 5426 S SHIELDS AVE 5300 S PRINCETON AVE 4201 S CALUMET AVE 4308 S WABASH AVE 5300 S PRINCETON AVE 4201 S CALUMET AVE 4368 S WABASH AVE | Owned by City | RM-5 RS-3 RM-5 RS-3 RM-5 RM-5 RM-5 B3-1 RM-5 B3-1 RM-5 RM-5 RM-5 RM-5 RM-5 RM-5 RM-5 RM-5 | 3 GRAND BOULEVARD 3 NEW CITY 3 GRAND BOULEVARD 3 FULLER PARK 3 DOUGLAS 3 WASHINGTON PARK 3 GRAND BOULEVARD 3 GRAND BOULEVARD 3 GRAND BOULEVARD 3 ENGLEWOOD 3 WASHINGTON PARK 3 GRAND BOULEVARD 4 GRAND BOULEVARD 5 FULLER PARK 5 GRAND BOULEVARD 5 FULLER PARK 5 GRAND BOULEVARD 6 FULLER PARK 7 FULLER PARK 7 GRAND BOULEVARD | Partially Verified - | |
| 20-03-200-007-0000 20-09-318-041-0000 20-10-207-022-0000 20-04-443-025-0000 17-34-313-008-0000 20-10-310-011-011-0000 20-10-202-019-0000 20-13-409-007-0000 20-13-409-007-0000 20-13-409-007-0000 20-13-345-008-0000 20-03-414-032-0000 20-03-213-0000 20-03-213-0000 20-03-213-0000 20-03-213-0000 20-03-213-0000 20-03-213-0000 20-03-213-0000 20-03-213-0000 20-03-213-0000 20-03-213-0000 20-03-213-0000 20-03-213-0000 20-03-213-0000 20-03-213-0000 20-03-213-0000 20-03-213-0000 20-03-213-001-0000 20-03-213-001-0000 20-03-213-001-0000 20-03-213-001-0000 20-03-213-001-0000 20-03-418-048-0000 20-03-418-048-0000 20-03-418-048-0000 20-03-418-048-0000 20-03-418-048-0000 20-03-418-048-0000 20-03-418-048-0000 20-03-418-048-0000 20-03-418-048-0000 20-03-418-048-0000 20-03-418-048-0000 20-03-418-048-0000 20-03-418-048-0000 20-03-418-048-0000 20-03-418-048-0000 | 3923 S DR MARTIN LUTHER KING JR DR 5340 S LOWE AVE 430 E 48TH PL 148 W SWANN ST 3706 S WABASH AVE 5337 S INDIANA AVE 4738 S ST LAWRENCE AVE 44515 VINCENNES AVE 5645 S WENTWORTH AVE 5246 S CALUMET AVE 3723 S LA SALLE ST 5404 S SHELDS AVE 4510 S VINCENNES AVE 4816 S INDIANA AVE 521E OAKWOOD BLVD 3638 S WABASH AVE 4232 S CALUMET AVE 4232 S CALUMET AVE 4290 S CALUMET AVE 4510 S WINCENNES AVE 4409 S CALUMET AVE 4500 S S WABASH AVE 4500 S S WABASH AVE 4500 S S LA SALLE ST 542 S S HIELDS AVE 5500 S PRINCETON AVE 5600 S PRINCETON AVE 4201 S CALUMET AVE 4303 S PRINCETON AVE 4201 S CALUMET AVE 4303 S PRINCETON AVE 4201 S CALUMET AVE 4203 S VABASH AVE 4548 S CHAMPLAIN AVE 4847 S STATE ST 4843 S PRINCETON AVE 5618 S LA SALLE ST | Owned by City | RM-5 RS-3 RM-5 RS-3 RM-5 RM-5 RM-5 RM-5 RM-5 RM-5 RM-5 RM-5 | 3 GRAND BOULEVARD 3 NEW CITY 3 GRAND BOULEVARD 3 FULLER PARK 3 DOUGLAS 3 WASHINGTON PARK 3 GRAND BOULEVARD 3 FULLER PARK 4 GRAND BOULEVARD 5 GRAND BOULEVARD 5 GRAND BOULEVARD 6 GRAND BOULEVARD 7 GRAND BOULEVARD | Partially Verified - Unverified - Partially Verified - | |
| 20-03-200-007-0000 20-09-318-041-0000 20-10-207-022-0000 20-04-443-025-0000 17-34-313-008-0000 20-10-311-011-0000 20-10-202-019-0000 20-16-204-028-0000 20-16-204-028-0000 20-16-204-028-0000 20-13-33-415-008-0000 20-09-414-032-0000 20-09-414-032-0000 20-03-414-030-0000 20-03-203-027-0000 17-34-306-026-0000 20-03-120-03-120-03-120-0000 20-03-120-0000 20-03-118-018-0000 20-03-118-028-0000 20-03-118-028-0000 20-09-416-087-0000 20-09-416-087-0000 20-09-31-06-029-0000 20-03-31-06-029-0000 20-03-31-06-029-0000 20-03-31-06-029-0000 20-03-31-06-029-0000 20-03-31-06-029-0000 20-03-31-06-029-0000 20-03-31-06-029-0000 20-03-418-048-0000 20-03-418-048-0000 20-03-418-048-0000 20-03-418-048-0000 20-03-418-048-0000 20-03-416-041-00000 20-03-620-00000 20-03-620-00000 20-03-620-00000 20-03-620-00000 20-03-620-00000 20-03-620-00000 20-03-620-00000 20-03-620-00000 20-16-205-016-00000 | 3923 S DR MARTIN LUTHER KING JR DR 5340 S LOWE AVE 430 E 48TH PL 148 W SWANN ST 3706 S WABASH AVE 5337 S INDIANA AVE 4738 S ST LAWRENCE AVE 4451 S VINCENNES AVE 5645 S WENTWORTH AVE 5246 S CALUMET AVE 3723 S LA SALLE ST 5404 S SHIELDS AVE 4510 S VINCENNES AVE 4521 S CALUMET AVE 4532 S SHIELDS AVE 4597 S CALUMET AVE 4490 S CALUMET AVE 4591 S CALUMET AVE 4591 S CALUMET AVE 4505 S LA SALLE ST 5426 S WABASH AVE 4536 S WABASH AVE 4538 S CHAMPLAIN AVE 4548 S CHAMPLAIN AVE 4548 S CHAMPLAIN AVE 4548 S S CHAMPLAIN AVE 4548 S S CHAMPLAIN AVE 4548 S S CHAMPLAIN AVE 45618 S LA SALLE ST 5659 S LA SALLE ST | Owned by City | RM-5 RS-3 RM-5 RS-3 RM-5 RM-5 RM-5 RM-5 RM-5 RM-5 RM-5 RM-5 | 3 GRAND BOULEVARD 3 NEW CITY 3 GRAND BOULEVARD 3 FULLER PARK 3 DOUGLAS 3 WASHINGTON PARK 3 GRAND BOULEVARD 3 GRAND BOULEVARD 3 GRAND BOULEVARD 3 ENGLEWOOD 3 WASHINGTON PARK 3 GRAND BOULEVARD 3 FOR AND BOULEVARD 3 FULLER PARK 4 GRAND BOULEVARD 3 FULLER PARK 5 GRAND BOULEVARD 5 FULLER PARK 6 GRAND BOULEVARD 7 FULLER PARK 7 GRAND BOULEVARD 7 FULLER PARK 8 GRAND BOULEVARD 9 GRAND BOULEVARD 9 GRAND BOULEVARD 1 GRAND BOULEVARD 1 GRAND BOULEVARD 1 GRAND BOULEVARD 2 GRAND BOULEVARD 3 GRAND BOULEVARD 3 GRAND BOULEVARD 3 GRAND BOULEVARD 4 GRAND BOULEVARD 5 GRAND BOULEVARD 6 GRAND BOULEVARD 7 | Partially Verified - Partially | |
| 20-03-200-007-0000 20-09-318-041-0000 20-10-207-022-0000 20-04-443-025-0000 17-34-313-008-0000 20-10-311-011-0000 20-10-202-019-0000 20-10-305-047-0000 20-10-305-047-0000 20-10-305-047-0000 20-3414-032-0000 20-3414-032-0000 20-3414-032-0000 20-3414-032-0000 20-3414-030-0000 20-32-302-7-0000 17-34-306-026-0000 20-33-311-002-0000 20-33-311-002-0000 20-33-311-002-0000 20-33-311-002-0000 20-302-040-0000 20-03-311-002-0000 20-03-311-002-0000 20-03-311-002-0000 20-03-311-002-0000 20-03-311-002-0000 20-03-311-002-0000 20-03-311-002-0000 20-03-311-002-0000 20-03-311-002-0000 20-03-311-002-0000 20-03-311-002-0000 20-03-311-002-0000 20-03-313-0000 20-03-313-0000 20-03-313-0000 20-03-313-0000 20-03-313-0000 20-03-313-0000 20-03-313-0000 20-03-313-0000 20-03-313-00000 20-03-313-0000 20-03-313-0000 20-03-313-0000 20-03-313-0000 20-03-313-0000 20-03-313-0000 20-03-313-0000 20-03-313-0000 20-03-313-0000 20-03-313-0000 20-03-313-0000 20-03-313-0000 20-03-313-0000 20-03-313-0000 20-03-313-0000 20-03-313-0000 | 3923 S DR MARTIN LUTHER KING JR DR 5340 S LOWE AVE 430 E 48TH PL 148 W SWANN ST 3706 S WABASH AVE 5337 S INDIANA AVE 4738 S ST LAWRENCE AVE 4451 S VINCENNES AVE 5645 S WENTWORTH AVE 5246 S CALUMET AVE 3723 S LA SALLE ST 5404 S SHIELDS AVE 4510 S VINCENNES AVE 4511 S TO SALLE ST 5134 S LOWE AVE 524 S S HELDOS AVE 4007 S CALUMET AVE 4009 S CALUMET AVE 4009 S CALUMET AVE 4009 S CALUMET AVE 5500 S LA SALLE ST 5426 S SHELDOS AVE 5500 S PRINCETON AVE 4201 S CALUMET AVE 4361 S VINDENS AVE 4548 S CHAMPLAIN AVE 4447 S STATE ST 4445 S PRINCETON AVE 5618 S LA SALLE ST 5659 S LA SALLE ST 5659 S LA SALLE ST | Owned by City | RM-5 RS-3 RM-5 RS-3 RM-5 RM-5 RM-5 RM-5 RM-5 RM-5 RM-5 RM-5 | 3 GRAND BOULEVARD 3 NEW CITY 3 GRAND BOULEVARD 3 FULLER PARK 3 DOUGLAS 3 WASHINGTON PARK 3 GRAND BOULEVARD 3 GRAND BOULEVARD 3 GRAND BOULEVARD 3 ENGLEWOOD 3 WASHINGTON PARK 3 GRAND BOULEVARD 4 GRAND BOULEVARD 5 GRAND BOULEVARD 7 ENGLEWOOD 7 FULLER PARK 7 FULLER PARK 8 GRAND BOULEVARD 9 FULLER PARK 9 GRAND BOULEVARD 9 GRAND BOULEVARD 1 GRAND BOULEVARD 1 GRAND BOULEVARD 1 GRAND BOULEVARD 1 GRAND BOULEVARD 2 GRAND BOULEVARD 3 GRAND BOULEVARD 3 GRAND BOULEVARD 4 GRAND BOULEVARD 5 GRAND BOULEVARD 6 GRAND BOULEVARD 7 FULLER PARK 8 GRAND BOULEVARD 9 GRAND BOULEVARD 9 GRAND BOULEVARD 1 GRAND BOULEVARD 2 GRAND BOULEVARD 3 GRAND BOULEVARD 3 GRAND BOULEVARD 3 GRAND BOULEVARD 3 GRAND BOULEVARD 4 GRAND BOULEVARD 5 GRAND BOULEVARD 5 GRAND BOULEVARD 6 GRAND BOULEVARD 7 GRAND BOULEVARD 7 GRAND BOULEVARD 8 GRAND BOULEVARD 9 GRAND BOULEVARD | Partially Verified - | |
| 20-03-200-007-0000 20-09-318-041-0000 20-10-207-022-0000 20-04-443-025-0000 17-34-313-008-0000 20-10-202-019-0000 20-10-202-019-0000 20-10-202-019-0000 20-10-305-047-0000 20-10-305-047-0000 20-10-305-047-0000 20-3141-032-0000 20-3141-032-0000 20-3141-030-0000 20-3141-030-0000 20-312-038-0000 20-312-038-0000 20-312-038-0000 20-312-038-0000 20-31-31-005-0000 20-31-31-005-0000 20-03-118-028-0000 20-03-118-028-0000 20-03-118-028-0000 20-03-118-028-0000 20-03-118-028-0000 20-03-118-028-0000 20-03-118-028-0000 20-03-118-028-0000 20-03-118-028-0000 20-03-118-028-0000 20-03-118-028-0000 20-03-118-028-0000 20-03-118-028-0000 20-03-118-028-0000 20-03-118-028-0000 20-03-118-028-0000 20-03-118-028-0000 20-03-118-028-0000 20-03-118-048-0000 20-03-118-048-0000 20-03-118-048-0000 20-03-118-048-0000 20-03-118-048-0000 20-10-106-042-0000 20-16-204-050-0000 20-16-205-016-0000 20-16-205-016-0000 20-13-310-027-0000 | 3923 S DR MARTIN LUTHER KING JR DR 5340 S LOWE AVE 430 E 48TH PL 148 W SWANN ST 3706 S WABASH AVE 5337 S INDIANA AVE 4738 S ST LAWRENCE AVE 4451 S VINCENNES AVE 5645 S WENTWORTH AVE 5246 S CALUMET AVE 3723 S LA SALLE ST 5404 S SHIELDS AVE 4510 S VINCENNES AVE 4510 S VINCENNES AVE 4510 S VINCENNES AVE 4510 S VINCENNES AVE 4516 S INDIANA AVE 521 E OAKWOOD BLVD 3638 S WABASH AVE 4232 S CALUMET AVE 4323 S CALUMET AVE 4390 S SALUS SHIELDS AVE 4409 S CALUMET AVE 4509 S S LA SALLE ST 5559 S LA SALLE ST 5509 S PRINCETON AVE 4201 S CALUMET AVE 4306 S WABASH AVE 4518 S CHAMPLAIN AVE 4847 S STATE ST 4451 S PRINCETON AVE 4518 S CHAMPLAIN AVE 4545 S PRINCETON AVE 4546 S CALUMET AVE | Owned by City | RM-5 RS-3 RM-5 RS-3 RM-5 RM-5 RM-5 RM-5 RM-5 RM-5 RM-5 RM-5 | 3 GRAND BOULEVARD 3 NEW CITY 3 FULLER PARK 3 DOUGLAS 3 WASHINGTON PARK 3 GRAND BOULEVARD 4 GRAND BOULEVARD 5 GRAND BOULEVARD 5 GRAND BOULEVARD 5 GRAND BOULEVARD 6 GRAND BOULEVARD 7 GRAND BOULEVARD | Partially Verified - Partially | |
| 20-03-200-007-0000 20-09-318-041-0000 20-10-207-022-0000 20-04-443-025-0000 17-34-313-008-0000 20-10-311-011-0000 20-10-202-019-0000 20-10-305-047-0000 20-10-305-047-0000 20-10-305-047-0000 20-3414-032-0000 20-3414-032-0000 20-3414-032-0000 20-3414-032-0000 20-3414-030-0000 20-32-302-7-0000 17-34-306-026-0000 20-33-311-002-0000 20-33-311-002-0000 20-33-311-002-0000 20-33-311-002-0000 20-302-040-0000 20-03-311-002-0000 20-03-311-002-0000 20-03-311-002-0000 20-03-311-002-0000 20-03-311-002-0000 20-03-311-002-0000 20-03-311-002-0000 20-03-311-002-0000 20-03-311-002-0000 20-03-311-002-0000 20-03-311-002-0000 20-03-311-002-0000 20-03-313-0000 20-03-313-0000 20-03-313-0000 20-03-313-0000 20-03-313-0000 20-03-313-0000 20-03-313-0000 20-03-313-0000 20-03-313-00000 20-03-313-0000 20-03-313-0000 20-03-313-0000 20-03-313-0000 20-03-313-0000 20-03-313-0000 20-03-313-0000 20-03-313-0000 20-03-313-0000 20-03-313-0000 20-03-313-0000 20-03-313-0000 20-03-313-0000 20-03-313-0000 20-03-313-0000 20-03-313-0000 | 3923 S DR MARTIN LUTHER KING JR DR 5340 S LOWE AVE 430 E 48TH PL 148 W SWANN ST 3706 S WABASH AVE 5337 S INDIANA AVE 4738 S ST LAWRENCE AVE 44515 VINCENNES AVE 54615 S WENTWORTH AVE 5246 S CALUMET AVE 3723 S LA SALLE ST 5404 S SHIELDS AVE 4510 S VINCENNES AVE 4511 S VINCENNES AVE 4512 S CALUMET AVE 4323 S CALUMET AVE 4323 C SCALUMET AVE 409 S CALUMET AVE 409 S CALUMET AVE 409 S CALUMET AVE 5500 S LA SALLE ST 5426 S SHIELDS AVE 5300 S PRINCETON AVE 4510 S CHAUMET AVE 4548 S CHAMPLAIN AVE 4548 S CHAMPLAIN AVE 4548 S CHAMPLAIN AVE 4548 S CHAMPLAIN AVE 5618 S LA SALLE ST 5659 S LA SALLE ST 56428 S INDIANA AVE | Owned by City | RM-5 RS-3 RM-5 RS-3 RM-5 RM-5 RM-5 RM-5 RM-5 RM-5 RM-5 RM-5 | 3 GRAND BOULEVARD 3 NEW CITY 3 GRAND BOULEVARD 3 FULLER PARK 3 DOUGLAS 3 WASHINGTON PARK 3 GRAND BOULEVARD 3 GRAND BOULEVARD 3 GRAND BOULEVARD 3 ENGLEWOOD 3 WASHINGTON PARK 3 GRAND BOULEVARD 4 GRAND BOULEVARD 5 GRAND BOULEVARD 5 FULLER PARK 5 GRAND BOULEVARD 6 GRAND BOULEVARD 7 FULLER PARK 7 FULLER PARK 7 FULLER PARK 8 GRAND BOULEVARD 9 GRAND BOULEVARD 9 GRAND BOULEVARD 1 GRAND BOULEVARD 1 GRAND BOULEVARD 1 GRAND BOULEVARD 1 GRAND BOULEVARD 2 GRAND BOULEVARD 3 GRAND BOULEVARD 3 GRAND BOULEVARD 4 GRAND BOULEVARD 5 GRAND BOULEVARD 5 GRAND BOULEVARD 6 GRAND BOULEVARD 7 GRAND BOULEVARD | Partially Verified - Partially | |
| 20-03-200-007-0000 20-09-318-041-0000 20-10-207-022-0000 20-04-443-025-0000 17-34-313-008-0000 20-10-202-019-0000 20-10-202-019-0000 20-10-202-019-0000 20-10-305-047-0000 20-10-305-047-0000 20-10-305-047-0000 20-3141-032-0000 20-3141-032-0000 20-3141-030-0000 20-3141-030-0000 20-312-038-0000 20-312-038-0000 20-312-038-0000 20-312-038-0000 20-31-31-005-0000 20-31-31-005-0000 20-03-118-028-0000 20-03-118-028-0000 20-03-118-028-0000 20-03-118-028-0000 20-03-118-028-0000 20-03-118-028-0000 20-03-118-028-0000 20-03-118-028-0000 20-03-118-028-0000 20-03-118-028-0000 20-03-118-028-0000 20-03-118-028-0000 20-03-118-028-0000 20-03-118-028-0000 20-03-118-028-0000 20-03-118-028-0000 20-03-118-028-0000 20-03-118-028-0000 20-03-118-048-0000 20-03-118-048-0000 20-03-118-048-0000 20-03-118-048-0000 20-03-118-048-0000 20-10-106-042-0000 20-16-204-050-0000 20-16-205-016-0000 20-16-205-016-0000 20-13-310-027-0000 | 3923 S DR MARTIN LUTHER KING JR DR 5340 S LOWE AVE 430 E 48TH PL 148 W SWANN ST 3706 S WABASH AVE 5337 S INDIANA AVE 4738 S ST LAWRENCE AVE 4451 S VINCENNES AVE 5645 S WENTWORTH AVE 5246 S CALUMET AVE 3723 S LA SALLE ST 5404 S SHIELDS AVE 4510 S VINCENNES AVE 4510 S VINCENNES AVE 4510 S VINCENNES AVE 4510 S VINCENNES AVE 4516 S INDIANA AVE 521 E OAKWOOD BLVD 3638 S WABASH AVE 4232 S CALUMET AVE 4323 S CALUMET AVE 4390 S SALUS SHIELDS AVE 4409 S CALUMET AVE 4509 S S LA SALLE ST 5559 S LA SALLE ST 5509 S PRINCETON AVE 4201 S CALUMET AVE 4306 S WABASH AVE 4518 S CHAMPLAIN AVE 4847 S STATE ST 4451 S PRINCETON AVE 4518 S CHAMPLAIN AVE 4545 S PRINCETON AVE 4546 S CALUMET AVE | Owned by City | RM-5 RS-3 RM-5 RS-3 RM-5 RM-5 RM-5 RM-5 RM-5 RM-5 RM-5 RM-5 | 3 GRAND BOULEVARD 3 NEW CITY 3 FULLER PARK 3 DOUGLAS 3 WASHINGTON PARK 3 GRAND BOULEVARD 4 GRAND BOULEVARD 5 GRAND BOULEVARD 5 GRAND BOULEVARD 5 GRAND BOULEVARD 6 GRAND BOULEVARD 7 GRAND BOULEVARD | Partially Verified - Partially | |
| 20-03-200-007-0000 20-03-18-041-0000 20-10-207-022-0000 20-04-443-025-0000 17-34-313-008-0000 20-10-311-011-0000 20-10-202-019-0000 20-10-305-047-0000 20-10-305-047-0000 20-10-305-047-0000 20-03-414-032-0000 20-03-414-032-0000 20-03-414-032-0000 20-03-414-030-0000 20-03-418-014-0000 20-03-203-027-0000 17-34-306-026-0000 20-03-118-026-0000 20-03-118-026-0000 20-03-118-026-0000 20-03-118-028-0000 20-03-118-028-0000 20-03-118-028-0000 20-03-118-028-0000 20-03-118-028-0000 20-03-118-028-0000 20-03-118-028-0000 20-03-118-028-0000 20-03-118-028-0000 20-03-118-028-0000 20-03-118-028-0000 20-03-118-028-0000 20-03-118-028-0000 20-03-118-028-0000 20-03-118-028-0000 20-03-118-028-0000 20-03-118-038-0000 20-03-118-038-0000 20-03-118-038-0000 20-03-118-038-0000 20-03-118-038-0000 20-03-118-038-0000 20-03-118-038-0000 20-03-118-038-0000 20-03-118-038-0000 20-03-118-038-0000 20-03-118-038-0000 20-03-118-038-0000 20-03-118-038-0000 20-03-118-038-0000 20-03-118-038-0000 20-03-118-038-0000 20-03-118-038-0000 20-03-118-038-0000 20-03-118-038-0000 20-03-118-038-0000 20-03-118-038-0000 | 3923 S DR MARTIN LUTHER KING JR DR 5340 S LOWE AVE 430 E 48TH PL 148 W SWANN ST 3706 S WABASH AVE 5337 S INDIANA AVE 4738 S ST LAWRENCE AVE 44515 VINCENNES AVE 54615 S WENTWORTH AVE 5246 S CALUMET AVE 3723 S LA SALLE ST 5404 S SHIELDS AVE 4510 S VINCENNES AVE 4511 S VINCENNES AVE 4512 S CALUMET AVE 4323 S CALUMET AVE 4323 C SCALUMET AVE 409 S CALUMET AVE 409 S CALUMET AVE 409 S CALUMET AVE 5500 S LA SALLE ST 5426 S SHIELDS AVE 5300 S PRINCETON AVE 4510 S CHAUMET AVE 4548 S CHAMPLAIN AVE 4548 S CHAMPLAIN AVE 4548 S CHAMPLAIN AVE 4548 S CHAMPLAIN AVE 5618 S LA SALLE ST 5659 S LA SALLE ST 56428 S INDIANA AVE | Owned by City | RM-5 RS-3 RM-5 RS-3 RM-5 RM-5 RM-5 RM-5 RM-5 RM-5 RM-5 RM-5 | 3 GRAND BOULEVARD 3 NEW CITY 3 GRAND BOULEVARD 3 FULLER PARK 3 DOUGLAS 3 WASHINGTON PARK 3 GRAND BOULEVARD 3 GRAND BOULEVARD 3 GRAND BOULEVARD 3 ENGLEWOOD 3 WASHINGTON PARK 3 GRAND BOULEVARD 4 GRAND BOULEVARD 5 GRAND BOULEVARD 5 FULLER PARK 5 GRAND BOULEVARD 6 GRAND BOULEVARD 7 FULLER PARK 7 FULLER PARK 7 FULLER PARK 8 GRAND BOULEVARD 9 GRAND BOULEVARD 9 GRAND BOULEVARD 1 GRAND BOULEVARD 1 GRAND BOULEVARD 1 GRAND BOULEVARD 1 GRAND BOULEVARD 2 GRAND BOULEVARD 3 GRAND BOULEVARD 3 GRAND BOULEVARD 4 GRAND BOULEVARD 5 GRAND BOULEVARD 5 GRAND BOULEVARD 6 GRAND BOULEVARD 7 GRAND BOULEVARD | Partially Verified - Partially | |
| 20-03-200-007-0000 20-09-318-041-0000 20-10-207-022-0000 20-04-443-025-0000 17-34-313-008-0000 20-10-202-019-0000 20-10-202-019-0000 20-10-202-019-0000 20-10-305-047-0000 20-10-305-047-0000 20-10-305-047-0000 20-3141-032-0000 20-3141-032-0000 20-3141-030-0000 20-3141-030-0000 20-312-038-0000 20-312-038-0000 20-312-038-0000 20-312-038-0000 20-31-31-005-0000 20-31-31-005-0000 20-31-31-005-0000 20-31-31-005-0000 20-31-31-005-0000 20-31-31-005-0000 20-31-31-005-0000 20-31-31-005-0000 20-31-31-005-0000 20-31-31-005-0000 20-31-31-005-0000 20-09-414-053-0000 20-09-414-053-0000 20-09-414-053-0000 20-09-416-087-0000 20-03-118-048-0000 20-03-118-048-0000 20-03-111-011-0000 20-16-204-050-0000 20-16-204-050-0000 20-16-205-016-0000 20-16-205-016-0000 20-10-305-043-0000 20-16-10-10-0000 20-16-205-016-0000 20-16-205-016-0000 20-16-205-016-0000 20-16-305-043-0000 | 3923 S DR MARTIN LUTHER KING JR DR 5340 S LOWE AVE 430 E 48TH PL 148 W SWANN ST 3706 S WABASH AVE 5337 S INDIANA AVE 4738 S ST LAWRENCE AVE 4451 S VINCENNES AVE 5645 S WENTWORTH AVE 5246 S CALUMET AVE 3723 S LA SALLE ST 5404 S SHIELDS AVE 4510 S VINCENNES AVE 4510 S VINCENNES AVE 4510 S VINCENNES AVE 4510 S VINCENNES AVE 4516 S INDIANA AVE 521 E OAKWOOD BLVD 3638 S WABASH AVE 4232 S CALUMET AVE 432 S CALUMET AVE 4390 S CALUMET AVE 4390 S CALUMET AVE 4409 S CALUMET AVE 4409 S CALUMET AVE 4409 S CALUMET AVE 4510 S SHIELDS AVE 5500 S PRINCETON AVE 4201 S CALUMET AVE 4201 S CALUMET AVE 4361 S WABASH AVE 4254 S SHIELDS AVE 4261 S CALUMET AVE 4361 S CALUMET AVE 4362 S WABASH AVE 4545 S SHIELDS AVE 5500 S PRINCETON AVE 4201 S CALUMET AVE 4363 S CHAMPLAIN AVE 4445 S CALUMET AVE 4543 S PRINCETON AVE 5451 S LA SALLE ST 5659 S LA SALLE ST | Owned by City | RM-5 RS-3 RM-5 RS-3 RM-5 RM-5 RM-5 RM-5 RM-5 RM-5 RM-5 RM-5 | 3 GRAND BOULEVARD 3 NEW CITY 3 GRAND BOULEVARD 3 FULLER PARK 3 DOUGLAS 3 WASHINGTON PARK 3 GRAND BOULEVARD 4 GRAND BOULEVARD 5 GRAND BOULEVARD 5 GRAND BOULEVARD 6 GRAND BOULEVARD 7 FULLER PARK 7 GRAND BOULEVARD | Partially Verified - Partially | |
| 20-03-200-007-0000 20-03-18-041-0000 20-10-207-022-0000 20-04-443-025-0000 17-34-313-008-0000 20-10-311-011-0000 20-10-202-019-0000 20-10-305-047-0000 20-10-305-047-0000 20-10-305-047-0000 20-03-414-032-0000 20-03-414-032-0000 20-03-414-032-0000 20-03-414-032-0000 20-03-418-014-0000 20-03-203-027-0000 17-34-306-026-0000 20-03-118-026-0000 20-03-118-026-0000 20-03-118-026-0000 20-03-118-028-0000 20-03-118-028-0000 20-03-118-028-0000 20-03-118-028-0000 20-03-118-028-0000 20-03-118-028-0000 20-03-118-028-0000 20-03-118-028-0000 20-03-118-028-0000 20-03-118-028-0000 20-03-118-028-0000 20-03-118-038-0000 20-03-118-038-0000 20-03-118-038-0000 20-03-118-038-0000 20-03-118-038-0000 20-03-118-038-0000 20-03-118-038-0000 20-03-118-038-0000 20-03-118-038-0000 20-03-118-038-0000 20-03-118-038-0000 20-03-118-038-0000 20-03-118-038-0000 20-03-118-038-0000 20-03-118-038-0000 20-03-118-038-0000 20-03-118-038-0000 20-03-118-038-0000 20-03-118-038-0000 20-03-118-038-0000 20-03-118-038-0000 20-03-118-038-0000 20-03-118-038-0000 20-03-118-038-0000 20-03-118-038-0000 20-03-118-038-0000 20-03-118-038-0000 20-03-118-038-0000 20-03-118-038-0000 20-03-118-038-0000 20-03-118-038-0000 20-03-118-038-0000 20-03-118-038-00000 20-03-118-038-0000 20-03-118-038-0000 20-03-118-038-0000 20-03-118-038-0000 20-03-118-038-0000 20-03-118-038-0000 20-03-118-038-0000 20-03-118-038-0000 20-03-118-038-0000 20-03-118-038-00000 20-03-118-038-0000 20-03-118-038-0000 20-03-118-038-0000 20-03-118-038-0000 20-03-118-038-0000 20-03-118-038-0000 20-03-118-038-0000 20-03-118-038-0000 20-03-118-038-0000 20-03-118-038-0000 20-03-118-038-0000 20-03-118-038-0000 20-03-118-038-0000 | 3923 S DR MARTIN LUTHER KING JR DR 5340 S LOWE AVE 430 E 48TH PL 148 W SWANN ST 3706 S WABASH AVE 5337 S INDIANA AVE 4738 S ST LAWRENCE AVE 4451 S VINCENNES AVE 5645 S WENTWORTH AVE 5246 S CALUMET AVE 3723 S LA SALE ST 5404 S SHIELDS AVE 4510 S VINCENNES AVE 4511 S VINCENNES AVE 4516 S INDIANA AVE 521 E OAKWOOD BLVD 3638 S WABASH AVE 4232 S CALUMET AVE 4325 S CALUMET AVE 4097 S CALUMET AVE 4097 S CALUMET AVE 4097 S CALUMET AVE 4097 S CALUMET AVE 5500 S LA SALE ST 5426 S SHIELDS AVE 5300 S PRINCETON AVE 4036 S WABASH AVE 4548 S CHAMPLAIN AVE 4548 S CHAMPLAIN AVE 4548 S CHAMPLAIN AVE 4548 S CHAMPLAIN AVE 4548 S PRINCETON AVE 5618 S LA SALLE ST 5695 S LA SALLE ST 5695 S LA SALLE ST 5424 S CALUMET AVE 5648 S LA SALLE ST 5644 S CALUMET AVE 5648 S LA SALLE ST 5544 S CALUMET AVE 5648 S LA SALLE ST 5544 S CALUMET AVE 5648 S LA SALLE ST 5544 S CALUMET AVE 5648 S LA SALLE ST 5544 S CALUMET AVE | Owned by City | RM-5 RS-3 RM-5 RS-3 RM-5 RM-5 RM-5 RM-5 RM-5 RM-5 RM-5 RM-5 | 3 GRAND BOULEVARD 3 NEW CITY 3 GRAND BOULEVARD 3 FULLER PARK 3 DOUGLAS 3 WASHINGTON PARK 3 GRAND BOULEVARD 3 GRAND BOULEVARD 3 GRAND BOULEVARD 3 ENGLEWOOD 3 WASHINGTON PARK 3 GRAND BOULEVARD 4 GRAND BOULEVARD 5 ENGLEWOOD 5 GRAND BOULEVARD 6 GRAND BOULEVARD 7 FULLER PARK 7 FULLER PARK 7 FULLER PARK 8 GRAND BOULEVARD 9 FULLER PARK 9 GRAND BOULEVARD 1 GRAND BOULEVARD 1 GRAND BOULEVARD 1 GRAND BOULEVARD 2 GRAND BOULEVARD 3 GRAND BOULEVARD 4 GRAND BOULEVARD 5 GRAND BOULEVARD 6 GRAND BOULEVARD 7 FULLER PARK 8 GRAND BOULEVARD 9 GRAND B | Partially Verified - Partially | |
| 20-03-200-007-0000 20-09-318-041-0000 20-10-207-022-0000 20-04-443-025-0000 17-34-313-008-0000 20-10-311-011-0000 20-10-202-019-0000 20-10-305-047-0000 20-10-305-047-0000 20-10-305-047-0000 20-33-414-032-0000 20-33-414-032-0000 20-33-414-032-0000 20-33-414-032-0000 20-33-414-030-0000 20-33-414-030-0000 20-33-21-0000 20-33-11-0000 20-33-21-0000 20-33-21-0000 20-33-311-005-0000 20-33-311-005-0000 20-03-118-018-0000 20-03-118-018-0000 20-03-118-018-0000 20-03-118-018-0000 20-03-118-018-0000 20-03-118-018-0000 20-03-118-018-0000 20-03-118-018-0000 20-03-118-018-0000 20-03-118-018-0000 20-03-118-018-0000 20-03-118-018-0000 20-03-118-018-0000 20-03-118-018-0000 20-03-118-018-0000 20-03-118-018-0000 20-03-118-018-0000 20-03-118-018-0000 20-03-118-018-0000 20-10-106-042-0000 20-10-303-021-0000 20-10-303-021-0000 20-10-303-021-0000 20-10-305-043-0000 20-09-9110-0000 20-09-9110-0000 20-09-9110-0000 20-09-9110-0000 | 3923 S DR MARTIN LUTHER KING JR DR 5340 S LOWE AVE 430 E 48TH PL 148 W SWANN ST 3706 S WABASH AVE 5337 S INDIANA AVE 4738 S ST LAWRENCE AVE 4451 S VINCENNES AVE 5645 S WENTWORTH AVE 5246 S CALUMET AVE 3723 S LA SALLE ST 5404 S SHIELDS AVE 4510 S VINCENNES AVE 4511 S TO SALLE ST 5134 S LOWE AVE 5242 S SHELDOS AVE 4409 S CALUMET AVE 4409 S CALUMET AVE 4409 S CALUMET AVE 4505 S W ABASH AVE 5500 S LA SALLE ST 5426 S SHELDOS AVE 4701 S CALUMET AVE 4701 S CALUMET AVE 4701 S CALUMET AVE 4701 S CALUMET AVE 4703 S WABASH AVE 5618 S LA SALLE ST 5659 S LA SALLE ST 5446 S CALUMET AVE 5648 S LA SALLE ST 5446 S CALUMET AVE 5648 S LA SALLE ST 5724 S CALUMET AVE 5648 S LA SALLE ST 5724 S CALUMET AVE 5724 S SALLE ST 5724 S CALUMET AVE | Owned by City | RM-5 RS-3 RM-5 RS-3 RM-5 RM-5 RM-5 RM-5 RM-5 RM-5 RM-5 RM-5 | 3 GRAND BOULEVARD 3 NEW CITY 3 GRAND BOULEVARD 3 FULLER PARK 3 DOUGLAS 3 WASHINGTON PARK 3 GRAND BOULEVARD 3 GRAND BOULEVARD 3 GRAND BOULEVARD 3 ENGLEWOOD 3 WASHINGTON PARK 4 ARMOUR SQUARE 5 GRAND BOULEVARD 5 GRAND BOULEVARD 6 GRAND BOULEVARD 7 GRAND BOULEVARD 7 GRAND BOULEVARD 8 GRAND BOULEVARD 9 GRAND BOULEVARD 9 GRAND BOULEVARD 10 GRAND BOULEVARD 11 GRAND BOULEVARD 12 GRAND BOULEVARD 13 GRAND BOULEVARD 14 GRAND BOULEVARD 15 GRAND BOULEVARD 16 GRAND BOULEVARD 17 GRAND BOULEVARD 18 GRAND BOULEVARD 28 GRAND BOULEVARD 39 GRAND BOULEVARD 30 GRAND BOULEVARD 31 GRAND BOULEVARD 31 GRAND BOULEVARD 32 GRAND BOULEVARD 33 GRAND BOULEVARD 34 GRAND BOULEVARD 35 GRAND BOULEVARD 36 GRAND BOULEVARD 37 GRAND BOULEVARD 38 GRAND BOULEVARD 38 GRAND BOULEVARD 39 GRAND BOULEVARD 40 GRAND BOULEVARD 40 GRAND BOULEVARD 40 GRAND BOULEVARD 41 | Partially Verified - Partialy Verified - Partialy - | |
| 20-03-200-007-0000 20-09-318-041-0000 20-10-207-022-0000 20-04-443-025-0000 17-34-313-008-0000 20-10-202-019-0000 20-10-202-019-0000 20-10-202-019-0000 20-10-305-047-0000 20-10-305-047-0000 20-10-305-047-0000 20-3141-032-0000 20-3141-032-0000 20-3141-030-0000 20-3141-030-0000 20-312-038-0000 20-312-038-0000 20-312-038-0000 20-312-038-0000 20-31-31-005-0000 20-31-31-005-0000 20-31-31-005-0000 20-31-31-005-0000 20-31-31-005-0000 20-31-31-005-0000 20-31-31-005-0000 20-31-31-005-0000 20-31-31-005-0000 20-31-31-005-0000 20-31-31-005-0000 20-31-31-005-0000 20-31-31-005-0000 20-31-31-005-0000 20-31-31-005-0000 20-31-31-005-0000 20-31-31-005-0000 20-31-31-005-0000 20-31-31-005-0000 20-31-31-005-0000 20-31-31-005-0000 20-31-31-005-0000 20-31-31-005-0000 20-31-31-005-0000 20-31-31-005-0000 20-31-31-005-0000 20-31-31-005-0000 20-31-31-005-0000 20-31-31-005-0000 20-31-31-005-0000 20-31-31-005-0000 20-31-31-005-0000 20-31-31-005-0000 20-31-31-005-0000 20-31-31-005-0000 20-31-31-005-0000 20-31-31-005-0000 20-31-31-005-0000 20-31-31-005-0000 20-31-31-005-0000 20-31-31-005-0000 20-31-31-005-0000 20-31-31-005-0000 20-31-31-005-0000 20-31-31-005-0000 20-31-31-005-0000 20-31-31-005-0000 20-31-31-005-0000 20-31-31-005-0000 20-31-31-005-0000 20-31-31-005-0000 20-31-31-005-0000 20-31-31-005-0000 20-31-31-005-0000 20-31-31-005-0000 20-31-31-005-0000 20-31-31-005-0000 20-31-31-005-0000 20-31-31-005-0000 20-31-31-005-0000 20-31-31-005-0000 20-31-31-005-0000 20-31-31-005-0000 20-31-31-005-0000 20-31-31-005-0000 20-31-31-005-0000 20-31-31-005-0000 20-31-31-005-0000 20-31-31-005-0000 20-31-31-005-0000 20-31-31-005-0000 20-31-31-005-0000 20-31-31-005-0000 20-31-305-0000 20-31-305-0000 20-31-305-0000 | 3923 S DR MARTIN LUTHER KING JR DR 5340 S LOWE AVE 430 E 48TH PL 148 W SWANN ST 3706 S WABASH AVE 5337 S INDIANA AVE 4738 S ST LAWRENCE AVE 4451 S VINCENNES AVE 5645 S WENTWORTH AVE 5246 S CALUMET AVE 3723 S LA SALLE ST 5404 S SHIELDS AVE 4510 S VINCENNES AVE 4816 S INDIANA AVE 5211 E OAKWOOD BLVD 3638 S WABASH AVE 4232 S CALUMET AVE 4323 S CALUMET AVE 4324 S SHIELDS AVE 43907 S CALUMET AVE 43907 S CALUMET AVE 4409 S CALUMET AVE 4409 S CALUMET AVE 4500 S S HIELDS AVE 4409 S CALUMET AVE 4500 S S HIELDS AVE 4409 S CALUMET AVE 4500 S PRINCETON AVE 4201 S CALUMET AVE 4303 S WABASH AVE 4546 S WABASH AVE 4558 S CHAMPLAIN AVE 4545 S STATE ST 4446 S CALUMET AVE 4531 S PRINCETON AVE 4545 S PRINCETON AVE 4545 S PRINCETON AVE 4546 S CALUMET AVE 4545 S PRINCETON AVE 4546 S CALUMET AVE 4545 S PRINCETON AVE 4546 S CALUMET AVE 4547 S STATE ST 4446 S CALUMET AVE 4548 S CHAMPLAIN AVE 4549 S PRINCETON AVE 4540 S PRINCETON AVE 4540 S PRINCETON AVE 4540 S PRINCETON AVE | Owned by City | RM-5 RS-3 RM-5 RS-3 RM-5 RM-5 RM-5 RM-5 RM-5 RM-5 RM-5 RM-5 | 3 GRAND BOULEVARD 3 NEW CITY 3 GRAND BOULEVARD 3 FULLER PARK 3 DOUGLAS 3 WASHINGTON PARK 3 GRAND BOULEVARD 4 GRAND BOULEVARD 5 GRAND BOULEVARD 5 GRAND BOULEVARD 6 GRAND BOULEVARD 7 GRAND BOULE | Partially Verified - Unverified - | |
| 20-03-200-007-0000 20-03-18-041-0000 20-10-207-022-0000 20-04-443-025-0000 17-34-313-008-0000 20-10-311-011-0000 20-10-202-019-0000 20-10-305-047-0000 20-10-305-047-0000 20-10-305-047-0000 20-33-414-032-0000 20-33-414-032-0000 20-33-414-032-0000 20-33-414-032-0000 20-33-414-030-0000 20-33-414-030-0000 20-33-414-030-0000 20-33-13-0626-0000 20-33-13-0626-0000 20-33-13-0000 20-33-13-0000 20-33-13-0000 20-33-13-0000 20-33-13-0000 20-33-13-0000 20-33-13-0000 20-33-13-0000 20-33-13-0000 20-33-13-0000 20-33-13-0000 20-33-13-0000 20-33-13-0000 20-33-13-0000 20-33-13-0000 20-33-13-0000 20-33-13-0000 20-33-13-0000 20-33-13-0000 20-33-13-00000 20-33-13-0000 20-33-13-0000 20-33-13-0000 20-33-13-0000 20-33-13-0000 20-33-13-0000 20-33-13-0000 20-33-13-0000 20-33-13-00000 20-13-13-0000 20-13-13-0000 20-13-13-0000 20-13-13-0000 20-13-13-0000 20-13-13-0000 20-13-13-0000 20-13-13-0000 20-13-13-0000 20-13-13-0000 20-13-13-0000 20-13-13-0000 20-13-13-0000 20-13-13-0000 20-13-13-0000 20-13-13-0000 20-13-13-0000 20-13-13-0000 20-13-13-0000 20-13-13-00000 20-13-13-00000 20-13-13-00000 20-13-13-00000 20-13-13-00000 20-13-13-00000 20-13-13-00000 20-13-13-00000 20-13-13-0000000000000000000000000000000 | 3923 S DR MARTIN LUTHER KING JR DR 5340 S LOWE AVE 430 E 48TH PL 148 W SWANN ST 3706 S WABASH AVE 5337 S INDIANA AVE 4738 S ST LAWRENCE AVE 4451 S VINCENNES AVE 5645 S WENTWORTH AVE 5246 S CALUMET AVE 3723 S LA SALLE ST 5404 S SHIELDS AVE 4510 S VINCENNES AVE 4516 S INDIANA AVE 521 E OAKWOOD BLVD 3638 S WABASH AVE 4232 S CALUMET AVE 4325 S CALUMET AVE 4325 S CALUMET AVE 4409 S CALUMET AVE 4409 S CALUMET AVE 4409 S CALUMET AVE 5500 S LA SALLE ST 5426 S SHIELDS AVE 5300 S PRINCETON AVE 4536 S WABASH AVE 4548 S CHAMPLAIN AVE 4548 S CHAMPLAIN AVE 4548 S CHAMPLAIN AVE 4548 S S HAS SALLE ST 5426 S SHILDS AVE 5618 S LA SALLE ST 5426 S SHILDS AVE 5628 S LA SALLE ST 5446 S CALUMET AVE 4548 S CHAMPLAIN AVE 4548 S INDIANA AVE 4646 S CALUMET AVE 5648 S LA SALLE ST 5234 S CALUMET AVE 5648 S LA SALLE ST 5640 S SALLE ST 5640 S PRINCETON AVE | Owned by City | RM-5 RS-3 RM-5 RS-3 RM-5 RM-5 RM-5 RM-5 RM-5 RM-5 RM-5 RM-5 | 3 GRAND BOULEVARD 3 NEW CITY 3 GRAND BOULEVARD 3 FULLER PARK 3 DOUGLAS 3 WASHINGTON PARK 3 GRAND BOULEVARD 3 GRAND BOULEVARD 3 GRAND BOULEVARD 3 ENGLEWOOD 3 WASHINGTON PARK 3 GRAND BOULEVARD 4 GRAND BOULEVARD 5 ENGLEWOOD 5 GRAND BOULEVARD 6 GRAND BOULEVARD 7 FULLER PARK 7 FULLER PARK 7 FULLER PARK 8 GRAND BOULEVARD 9 GRAND BOULEVARD 1 GRAND BOULEVARD 1 GRAND BOULEVARD 1 GRAND BOULEVARD 2 GRAND BOULEVARD 3 GRAND BOULEVARD 4 GRAND BOULEVARD 5 GRAND BOULEVARD 6 GRAND BOULEVARD 7 FULLER PARK 7 FULLER PARK 8 GRAND BOULEVARD 9 GRAND BOULEVARD 9 GRAND BOULEVARD 1 GRAND BOULEVARD 1 GRAND BOULEVARD 1 GRAND BOULEVARD 1 GRAND BOULEVARD 2 GRAND BOULEVARD 3 GRAND BOULEVARD 3 GRAND BOULEVARD 4 GRAND BOULEVARD 5 GRAND BOULEVARD 5 GRAND BOULEVARD 6 GRAND BOULEVARD 7 GRAND B | Partially Verified - Unverified - Partially Verified - Unverified - Partially Verified | |
| 20-03-200-007-0000 20-09-318-041-0000 20-10-207-022-0000 20-04-443-025-0000 17-34-313-008-0000 20-10-311-011-0000 20-10-302-011-00100 20-10-305-047-0000 20-10-305-047-0000 20-33-414-032-0000 20-33-414-032-0000 20-33-414-032-0000 20-33-414-030-0000 20-33-414-030-0000 20-33-414-030-0000 20-33-218-010-0000 20-33-218-018-018-018-018-018-018-018-018-018-0 | 3923 S DR MARTIN LUTHER KING JR DR 5340 S LOWE AVE 430 E 48TH PL 148 W SWANN ST 3706 S WABASH AVE 5337 S INDIANA AVE 4738 S ST LAWRENCE AVE 4451 S VINCENNES AVE 5465 S WENTWORTH AVE 5246 S CALUMET AVE 3723 S LA SALLE ST 5404 S SHIELDS AVE 4510 S VINCENNES AVE 4511 S S VINCENNES AVE 4512 S CALUMET AVE 4523 S CALUMET AVE 4697 S CALUMET AVE 469 S CALUMET AVE 4697 S CALUMET AVE 4698 S WABASH AVE 5500 S LA SALLE ST 5426 S SHIELDS AVE 5500 S PRINCETON AVE 4201 S CALUMET AVE 4548 S CHAMPLAIN AVE 4548 S CALUMET AVE 5698 S LA SALLE ST 5659 S LA SALLE ST 5659 S LA SALLE ST 5629 S LA SALLE ST 5234 S CALUMET AVE 5648 S LA SALLE ST 5234 S CALUMET AVE 5648 S LA SALLE ST 5234 S CALUMET AVE 5648 S LA SALLE ST 5234 S CALUMET AVE 5648 S LA SALLE ST 5234 S CALUMET AVE 5648 S LA SALLE ST 5234 S CALUMET AVE 5648 S LA SALLE ST 5234 S CALUMET AVE 5649 S PRINCETON AVE 4460 S PRINCETON AVE 5440 S PRINCETON AVE 54422 S PRINCETON AVE 54432 S PRINCETON AVE 54452 S PRINCETON AVE 54465 S LOWE AVE 55565 S LOWE AVE 55565 S LOWE AVE 55565 S LOWE AVE 55565 S LOWE AVE 55665 S LOWE AVE 55666 S LOWE AVE 5567 S LOWE AVE 55686 S LOWE AVE 557 S LO | Owned by City | RM-5 RS-3 RM-5 RS-3 RM-5 RM-5 RM-5 RM-5 RM-5 RM-5 RM-5 RM-5 | 3 GRAND BOULEVARD 3 NEW CITY 3 GRAND BOULEVARD 3 FULLER PARK 3 DOUGLAS 3 WASHINGTON PARK 3 GRAND BOULEVARD 4 GRAND BOULEVARD 5 GRAND BOULEVARD 5 GRAND BOULEVARD 6 GRAND BOULEVARD 7 GRAND BOULE | Partially Verified - Unverified - Unverified - Unverified - Unverified - Partially Verified - Unverified - Unverif | |
| 20-03-200-007-0000 20-09-318-041-0000 20-10-207-022-0000 20-04-443-025-0000 17-34-313-008-0000 20-10-310-011-010000 20-10-202-019-0000 20-10-305-047-0000 20-10-305-047-0000 20-10-305-047-0000 20-10-305-047-0000 20-3141-032-0000 20-3141-032-0000 20-3141-032-0000 20-3141-032-0000 20-312-038-0000 20-312-038-0000 20-312-038-0000 20-312-038-0000 20-31-31-005-0000 20-31-31-005-0000 20-31-31-005-0000 20-31-31-005-0000 20-31-31-005-0000 20-31-31-005-0000 20-31-31-005-0000 20-31-31-005-0000 20-31-31-005-0000 20-31-31-005-0000 20-31-31-005-0000 20-31-31-005-0000 20-31-31-005-0000 20-31-31-005-0000 20-31-31-005-0000 20-31-31-005-0000 20-31-31-005-0000 20-31-31-005-0000 20-31-31-005-0000 20-31-31-005-0000 20-31-31-005-0000 20-31-31-005-0000 20-31-31-005-0000 20-31-31-005-0000 20-31-31-005-0000 20-31-31-005-0000 20-31-31-005-0000 20-31-31-005-0000 20-31-31-005-0000 20-31-31-005-0000 20-31-31-005-0000 20-31-31-005-0000 20-31-31-005-0000 20-31-31-005-0000 20-31-31-005-0000 20-31-31-005-0000 20-31-31-005-0000 20-31-31-005-0000 20-31-31-005-0000 20-31-31-005-0000 20-31-31-005-0000 20-31-31-005-0000 20-31-31-005-0000 20-31-31-005-0000 20-31-31-005-0000 20-31-31-005-0000 20-31-31-005-0000 20-31-31-005-0000 20-31-31-005-0000 20-31-31-005-0000 20-31-31-005-0000 20-31-31-005-0000 20-31-31-005-0000 20-31-31-005-0000 20-31-31-005-0000 20-31-31-005-0000 20-31-31-005-0000 20-31-31-005-0000 20-31-31-005-0000 20-31-31-005-0000 20-31-31-005-0000 20-31-31-005-0000 20-31-31-005-0000 20-31-31-005-0000 20-31-31-005-0000 20-31-31-005-0000 20-31-31-005-0000 20-31-31-005-0000 20-31-31-005-0000 20-31-31-005-0000 20-31-31-005-0000 20-31-31-005-0000 20-31-31-005-0000 20-31-31-005-0000 20-31-31-005-0000 20-31-31-005-0000 20-31-31-005-0000 20-31-31-005-0000 20-31-31-005-0000 20-31-31-005-0000 20-31-31-005-0000 20-31-31-005-0000 20-31-31-005-0000 20-31-31-005-0000000000000000000000000000 | 3923 S DR MARTIN LUTHER KING JR DR 5340 S LOWE AVE 430 E 48TH PL 148 W SWANN ST 3706 S WABASH AVE 5337 S INDIANA AVE 4738 S ST LAWRENCE AVE 4451 S VINCENNES AVE 5645 S WENTWORTH AVE 5246 S CALUMET AVE 3723 S LA SALLE ST 5404 S SHIELDS AVE 4510 S VINCENNES AVE 4510 S VINCENNES AVE 4510 S VINCENNES AVE 4510 S VINCENNES AVE 4516 S INDIANA AVE 521 E OAKWOOD BLVD 3638 S WABASH AVE 4232 S CALUMET AVE 4232 S CALUMET AVE 4390 S SALLE ST 5134 S LOWE AVE 5542 S SHIELDS AVE 4409 S CALUMET AVE 4409 S CALUMET AVE 4500 S PRINCETON AVE 4201 S CALUMET AVE 4303 S WABASH AVE 4215 S SHIELDS AVE 4201 S CALUMET AVE 4306 S WABASH AVE 4546 S WABASH AVE 4546 S WABASH AVE 4546 S WABASH AVE 4546 S CALUMET AVE 4306 S WABASH AVE 4548 S CHAMPLAIN AVE 4449 S CALUMET AVE 4361 S CALUMET AVE 4375 S STATE ST 4453 S PRINCETON AVE 4548 S CALUMET AVE 5548 S LA SALLE ST 5559 S PRINCETON AVE 4461 S CALUMET AVE 5248 S INDIANA AVE 4047 S CALUMET AVE 5248 S INDIANA AVE 4040 S PRINCETON AVE 4460 S PRINCETON AVE 5405 S PRINCETON AVE | Owned by City | RM-5 RS-3 RM-5 RS-3 RM-5 RM-5 RM-5 RM-5 RM-5 RM-5 RM-5 RM-5 | 3 GRAND BOULEVARD 3 NEW CITY 3 GRAND BOULEVARD 3 FULLER PARK 3 DOUGLAS 3 WASHINGTON PARK 3 GRAND BOULEVARD 4 GRAND BOULEVARD 5 FULLER PARK 5 GRAND BOULEVARD 6 GRAND BOULEVARD 7 GRAND BOULEVARD | Partially Verified - Unverified - Unv | |
| 20-03-200-007-0000 20-09-318-041-0000 20-10-207-022-0000 20-04-443-025-0000 17-34-313-008-0000 20-10-311-011-0000 20-10-202-019-0000 20-10-305-047-0000 20-10-305-047-0000 20-10-305-047-0000 20-33-414-032-0000 20-33-414-032-0000 20-33-414-032-0000 20-33-414-032-0000 20-33-414-030-0000 20-33-414-030-0000 20-33-414-030-0000 20-31-33-415-026-0000 20-31-33-415-026-0000 20-31-31-0000 20-31-31-0000 20-31-31-0000 20-31-31-0000 20-31-31-0000 20-31-31-0000 20-31-31-0000 20-31-31-0000 20-31-31-0000 20-31-31-0000 20-31-31-0000 20-31-31-0000 20-31-31-0000 20-31-31-0000 20-31-31-0000 20-31-31-0000 20-31-31-0000 20-31-31-0000 20-31-31-0000 20-31-31-0000 20-31-31-0000 20-31-31-0000 20-31-31-0000 20-31-31-0000 20-31-31-0000 20-31-31-0000 20-31-31-0000 20-31-31-0000 20-31-31-0000 20-31-31-0000 20-31-31-0000 20-31-31-0000 20-31-31-0000 20-31-31-0000 20-31-31-0000 20-31-31-0000 20-31-31-0000 20-31-31-0000 20-31-0000 20-31-0000 20-31-0000 20-31-0000 20-31-0000 20-31-0000 20-31-0000 20-31-0000 20-31-0000 20-31-0000 20-31-0000 20-31-0000 20-31-0000 20-31-0000 20-31-0000 20-31-0000 20-31-00000 20-31-00000 20-31-00000 20-31-00000 20-31-00000 20-31-00000 20-31-00000 20-31-00000 20-31-00000 | 3923 S DR MARTIN LUTHER KING JR DR 5340 S LOWE AVE 430 E 48TH PL 148 W SWANN ST 3706 S WABASH AVE 5337 S INDIANA AVE 4738 S ST LAWRENCE AVE 4451 S VINCENNES AVE 5645 S WENTWORTH AVE 5246 S CALUMET AVE 3723 S LA SALLE ST 5404 S SHIELDS AVE 4510 S VINCENNES AVE 4516 IS INDIANA AVE 521 E OAKWOOD BLVD 3638 S WABASH AVE 4232 S CALUMET AVE 4325 S CALUMET AVE 4325 S CALUMET AVE 4409 S CALUMET AVE 4409 S CALUMET AVE 4409 S CALUMET AVE 5300 S PRINCETON AVE 4510 S WABASH AVE 5300 S PRINCETON AVE 4510 S VARABSH AVE 4548 S CHAMPLAIN AVE 4548 S IN SALLE ST 5426 S SHILDS AVE 559 S LA SALLE ST 5426 S SHILDS AVE 559 S LA SALLE ST 5426 S SHILDS AVE 5518 S LA SALLE ST 5524 S CALUMET AVE 5446 S CALUMET AVE 5446 S CALUMET AVE 5446 S CALUMET AVE 5448 S STATE ST 4446 S CALUMET AVE 5448 S STATE ST 5446 S CALUMET AVE 5448 S PRINCETON AVE 5440 S PRINCETON AVE 5405 S PRINCETON AVE 5405 S PRINCETON AVE | Owned by City | RM-5 RS-3 RM-5 RS-3 RM-5 RM-5 RM-5 RM-5 RM-5 RM-5 RM-5 RM-5 | 3 GRAND BOULEVARD 3 NEW CITY 3 GRAND BOULEVARD 3 FULLER PARK 3 DOUGLAS 3 WASHINGTON PARK 3 GRAND BOULEVARD 4 GRAND BOULEVARD 5 GRAND BOULEVARD 7 GRAND BOULEVARD 8 GRAND BOULEVARD 9 GRAND BOULEVARD 9 GRAND BOULEVARD 1 GRAND BOULEVARD 1 FULLER PARK 1 GRAND BOULEVARD 1 FULLER PARK 2 GRAND BOULEVARD 3 GRAND BOULEVARD 3 GRAND BOULEVARD 4 GRAND BOULEVARD 5 GRAND BOULEVARD 6 GRAND BOULEVARD 7 G | Partially Verified - Unverified | |
| 20-03-200-007-0000 20-09-318-041-0000 20-10-207-022-0000 20-04-443-025-0000 17-34-313-008-0000 20-10-310-011-010000 20-10-202-019-0000 20-10-305-047-0000 20-10-305-047-0000 20-10-305-047-0000 20-10-305-047-0000 20-3141-032-0000 20-3141-032-0000 20-3141-032-0000 20-3141-032-0000 20-312-038-0000 20-312-038-0000 20-312-038-0000 20-312-038-0000 20-31-31-005-0000 20-31-31-005-0000 20-31-31-005-0000 20-31-31-005-0000 20-31-31-005-0000 20-31-31-005-0000 20-31-31-005-0000 20-31-31-005-0000 20-31-31-005-0000 20-31-31-005-0000 20-31-31-005-0000 20-31-31-005-0000 20-31-31-005-0000 20-31-31-005-0000 20-31-31-005-0000 20-31-31-005-0000 20-31-31-005-0000 20-31-31-005-0000 20-31-31-005-0000 20-31-31-005-0000 20-31-31-005-0000 20-31-31-005-0000 20-31-31-005-0000 20-31-31-005-0000 20-31-31-005-0000 20-31-31-005-0000 20-31-31-005-0000 20-31-31-005-0000 20-31-31-005-0000 20-31-31-005-0000 20-31-31-005-0000 20-31-31-005-0000 20-31-31-005-0000 20-31-31-005-0000 20-31-31-005-0000 20-31-31-005-0000 20-31-31-005-0000 20-31-31-005-0000 20-31-31-005-0000 20-31-31-005-0000 20-31-31-005-0000 20-31-31-005-0000 20-31-31-005-0000 20-31-31-005-0000 20-31-31-005-0000 20-31-31-005-0000 20-31-31-005-0000 20-31-31-005-0000 20-31-31-005-0000 20-31-31-005-0000 20-31-31-005-0000 20-31-31-005-0000 20-31-31-005-0000 20-31-31-005-0000 20-31-31-005-0000 20-31-31-005-0000 20-31-31-005-0000 20-31-31-005-0000 20-31-31-005-0000 20-31-31-005-0000 20-31-31-005-0000 20-31-31-005-0000 20-31-31-005-0000 20-31-31-005-0000 20-31-31-005-0000 20-31-31-005-0000 20-31-31-005-0000 20-31-31-005-0000 20-31-31-005-0000 20-31-31-005-0000 20-31-31-005-0000 20-31-31-005-0000 20-31-31-005-0000 20-31-31-005-0000 20-31-31-005-0000 20-31-31-005-0000 20-31-31-005-0000 20-31-31-005-0000 20-31-31-005-0000 20-31-31-005-0000 20-31-31-005-0000 20-31-31-005-0000 20-31-31-005-0000 20-31-31-005-0000000000000000000000000000 | 3923 S DR MARTIN LUTHER KING JR DR 5340 S LOWE AVE 430 E 48TH PL 148 W SWANN ST 3706 S WABASH AVE 5337 S INDIANA AVE 4738 S ST LAWRENCE AVE 4451 S VINCENNES AVE 5465 S WENTWORTH AVE 5246 S CALUMET AVE 3723 S LA SALLE ST 5404 S SHIELDS AVE 4510 S VINCENNES AVE 4516 S S WABASH AVE 4223 S CALUMET AVE 4323 S CALUMET AVE 4409 S CALUMET AVE 4409 S CALUMET AVE 4409 S CALUMET AVE 4510 S VINCENDS AVE 5500 S PRINCETON AVE 4201 S CALUMET AVE 4201 S CALUMET AVE 4305 S WABASH AVE 5500 S PRINCETON AVE 4518 S CHAMPLAIN AVE 4548 S CALUMET AVE 5698 S LA SALLE ST 5699 S LA SALLE ST 5244 S CALUMET AVE 5648 S LA SALLE ST 5234 S CALUMET AVE 5648 S LA SALLE ST 5245 S PRINCETON AVE 4460 S PRINCETON AVE | Owned by City | RM-5 RS-3 RM-5 RS-3 RM-5 RM-5 RM-5 RM-5 RM-5 RM-5 RM-5 RM-5 | 3 GRAND BOULEVARD 3 NEW CITY 3 GRAND BOULEVARD 3 FULLER PARK 3 DOUGLAS 3 WASHINGTON PARK 3 GRAND BOULEVARD 4 GRAND BOULEVARD 5 FULLER PARK 5 GRAND BOULEVARD 6 GRAND BOULEVARD 7 GRAND BOULEVARD | Partially Verified - Partially | |
| 20-03-200-007-0000 20-09-318-041-0000 20-10-207-022-0000 20-04-443-025-0000 17-34-313-008-0000 20-10-311-011-0000 20-10-202-019-0000 20-10-305-047-0000 20-10-305-047-0000 20-10-305-047-0000 20-33-414-032-0000 20-33-414-032-0000 20-33-414-032-0000 20-33-414-032-0000 20-33-414-030-0000 20-33-414-030-0000 20-33-414-030-0000 20-31-33-415-026-0000 20-31-33-415-026-0000 20-31-31-0000 20-31-31-0000 20-31-31-0000 20-31-31-0000 20-31-31-0000 20-31-31-0000 20-31-31-0000 20-31-31-0000 20-31-31-0000 20-31-31-0000 20-31-31-0000 20-31-31-0000 20-31-31-0000 20-31-31-0000 20-31-31-0000 20-31-31-0000 20-31-31-0000 20-31-31-0000 20-31-31-0000 20-31-31-0000 20-31-31-0000 20-31-31-0000 20-31-31-0000 20-31-31-0000 20-31-31-0000 20-31-31-0000 20-31-31-0000 20-31-31-0000 20-31-31-0000 20-31-31-0000 20-31-31-0000 20-31-31-0000 20-31-31-0000 20-31-31-0000 20-31-31-0000 20-31-31-0000 20-31-31-0000 20-31-31-0000 20-31-0000 20-31-0000 20-31-0000 20-31-0000 20-31-0000 20-31-0000 20-31-0000 20-31-0000 20-31-0000 20-31-0000 20-31-0000 20-31-0000 20-31-0000 20-31-0000 20-31-0000 20-31-0000 20-31-00000 20-31-00000 20-31-00000 20-31-00000 20-31-00000 20-31-00000 20-31-00000 20-31-00000 20-31-00000 | 3923 S DR MARTIN LUTHER KING JR DR 5340 S LOWE AVE 430 E 48TH PL 148 W SWANN ST 3706 S WABASH AVE 5337 S INDIANA AVE 4738 S ST LAWRENCE AVE 4451 S VINCENNES AVE 5645 S WENTWORTH AVE 5246 S CALUMET AVE 3723 S LA SALLE ST 5404 S SHIELDS AVE 4510 S VINCENNES AVE 4516 IS INDIANA AVE 521 E OAKWOOD BLVD 3638 S WABASH AVE 4232 S CALUMET AVE 4325 S CALUMET AVE 4325 S CALUMET AVE 4409 S CALUMET AVE 4409 S CALUMET AVE 4409 S CALUMET AVE 5300 S PRINCETON AVE 4510 S WABASH AVE 5300 S PRINCETON AVE 4510 S VARABSH AVE 4548 S CHAMPLAIN AVE 4548 S IN SALLE ST 5426 S SHILDS AVE 559 S LA SALLE ST 5426 S SHILDS AVE 559 S LA SALLE ST 5426 S SHILDS AVE 5518 S LA SALLE ST 5524 S CALUMET AVE 5446 S CALUMET AVE 5446 S CALUMET AVE 5446 S CALUMET AVE 5448 S STATE ST 4446 S CALUMET AVE 5448 S STATE ST 5446 S CALUMET AVE 5448 S PRINCETON AVE 5440 S PRINCETON AVE 5405 S PRINCETON AVE 5405 S PRINCETON AVE | Owned by City | RM-5 RS-3 RM-5 RS-3 RM-5 RM-5 RM-5 RM-5 RM-5 RM-5 RM-5 RM-5 | 3 GRAND BOULEVARD 3 NEW CITY 3 GRAND BOULEVARD 3 FULLER PARK 3 DOUGLAS 3 WASHINGTON PARK 3 GRAND BOULEVARD 4 GRAND BOULEVARD 5 GRAND BOULEVARD 7 GRAND BOULEVARD 8 GRAND BOULEVARD 9 GRAND BOULEVARD 9 GRAND BOULEVARD 1 GRAND BOULEVARD 1 FULLER PARK 1 GRAND BOULEVARD 1 FULLER PARK 2 GRAND BOULEVARD 3 GRAND BOULEVARD 3 GRAND BOULEVARD 4 GRAND BOULEVARD 5 GRAND BOULEVARD 6 GRAND BOULEVARD 7 G | Partially Verified - Unverified | |
| 20-03-200-007-0000 20-09-318-041-0000 20-10-207-022-0000 20-04-443-025-0000 17-34-313-008-0000 20-10-311-011-0000 20-10-302-011-00100 20-10-305-047-0000 20-10-305-047-0000 20-33-414-032-0000 20-33-414-032-0000 20-33-414-032-0000 20-33-414-030-0000 20-33-414-030-0000 20-33-414-030-0000 20-33-112-031-0000 20-33-11-0000 20-33-11-0000 20-33-11-0000 20-33-11-0000 20-33-11-005-0000 20-33-11-005-0000 20-33-11-005-0000 20-03-118-018-010-0000 20-03-118-018-0000 20-03-118-018-0000 20-03-118-018-0000 20-03-118-018-0000 20-03-118-018-0000 20-03-118-018-0000 20-03-118-018-0000 20-03-118-018-0000 20-03-118-018-0000 20-03-118-018-0000 20-03-118-018-0000 20-03-118-018-0000 20-03-118-018-0000 20-03-118-018-0000 20-03-118-018-0000 20-03-118-018-0000 20-03-118-018-0000 20-118-028-0000 20-118-028-0000 20-118-028-0000 20-118-028-0000 20-03-118-018-0000 20-03-118-018-0000 20-03-118-018-0000 20-03-118-018-0000 20-03-118-018-0000 20-03-118-018-0000 20-03-118-018-0000 20-03-118-018-0000 20-03-118-018-0000 20-03-118-018-0000 20-03-118-018-0000 20-03-118-048-0000 20-03-118-048-0000 20-03-118-048-0000 20-03-118-048-0000 20-03-118-048-0000 20-03-118-048-0000 20-03-118-048-0000 20-03-118-048-0000 20-03-118-048-0000 20-03-118-048-0000 20-03-118-048-0000 20-03-118-048-0000 20-03-118-048-0000 20-03-118-048-0000 20-03-118-048-0000 20-03-118-048-0000 20-03-118-048-0000 20-03-118-048-0000 20-03-118-048-0000 20-03-118-048-0000 20-03-118-048-0000 20-03-118-048-0000 20-03-118-048-0000 | 3923 S DR MARTIN LUTHER KING JR DR 5340 S LOWE AVE 430 E 48TH PL 148 W SWANN ST 3706 S WABASH AVE 5337 S INDIANA AVE 4738 S ST LAWRENCE AVE 4451 S VINCENNES AVE 5465 S WENTWORTH AVE 5246 S CALUMET AVE 3723 S LA SALLE ST 5404 S SHIELDS AVE 4510 S VINCENNES AVE 4516 S S WABASH AVE 4223 S CALUMET AVE 4323 S CALUMET AVE 4409 S CALUMET AVE 4409 S CALUMET AVE 4409 S CALUMET AVE 4510 S VINCENDS AVE 5500 S PRINCETON AVE 4201 S CALUMET AVE 4201 S CALUMET AVE 4305 S WABASH AVE 5500 S PRINCETON AVE 4518 S CHAMPLAIN AVE 4548 S CALUMET AVE 5698 S LA SALLE ST 5699 S LA SALLE ST 5244 S CALUMET AVE 5648 S LA SALLE ST 5234 S CALUMET AVE 5648 S LA SALLE ST 5245 S PRINCETON AVE 4460 S PRINCETON AVE | Owned by City | RM-5 RS-3 RM-5 RS-3 RM-5 RM-5 RM-5 RM-5 RM-5 RM-5 RM-5 RM-5 | 3 GRAND BOULEVARD 3 NEW CITY 3 GRAND BOULEVARD 3 FULLER PARK 3 DOUGLAS 3 WASHINGTON PARK 3 GRAND BOULEVARD 4 GRAND BOULEVARD 5 GRAND BOULEVARD 5 GRAND BOULEVARD 6 GRAND BOULEVARD 7 GRAND BOULEVARD 7 GRAND BOULEVARD 8 GRAND BOULEVARD 9 GRAND BOULEVARD 9 GRAND BOULEVARD 1 GRAND BOULEVARD 1 GRAND BOULEVARD 1 FULLER PARK 1 FULLER PARK 2 GRAND BOULEVARD 3 GRAND BOULEVARD 3 GRAND BOULEVARD 4 GRAND BOULEVARD 5 GRAND BOULEVARD 6 GRAND BOULEVARD 7 G | Partially Verified - Partially | |
| 20-03-200-007-0000 20-09-318-041-0000 20-10-207-022-0000 20-04-443-025-0000 17-34-313-008-0000 20-10-311-011-0000 20-10-202-019-0000 20-16-204-028-0000 20-16-204-028-0000 20-10-305-047-0000 17-33-415-008-0000 20-09-414-032-0000 20-09-414-032-0000 20-03-314-030-0000 20-03-314-030-0000 20-03-314-030-0000 20-03-314-030-0000 20-03-314-030-0000 20-03-314-030-0000 20-03-314-030-0000 20-03-314-030-0000 20-03-314-030-0000 20-03-314-030-0000 20-03-314-030-0000 20-03-3118-028-0000 20-03-3118-028-0000 20-03-310-0000 20-03-310-0000 20-03-310-0000 20-03-310-0000 20-03-310-0000 20-03-310-0000 20-03-310-0000 20-03-310-0000 20-03-310-0000 20-03-310-0000 20-03-310-0000 20-03-310-0000 20-03-310-0000 20-03-310-0000 20-03-310-0000 20-03-310-0000 20-03-310-0000 20-03-310-0000 20-03-310-0000 20-03-310-0000 20-03-310-0000 20-03-310-0000 20-03-310-0000 20-03-310-0000 20-03-310-0000 20-03-310-0000 20-03-310-0000 20-03-310-0000 20-03-310-0000 20-03-310-0000 20-03-310-0000 20-03-310-0000 20-03-310-0000 20-03-310-0000 20-03-310-0000 20-03-310-0000 20-03-310-0000 20-03-310-0000 20-03-310-0000 20-03-310-0000 20-03-310-0000 20-03-310-0000 20-03-310-0000 20-03-310-0000 20-03-310-0000 20-03-310-0000 20-03-310-0000 20-03-310-0000 20-03-310-0000 20-03-310-0000 20-03-310-0000 20-03-310-0000 20-03-310-0000 20-03-310-0000 20-03-310-0000 20-03-310-0000 20-03-310-0000 20-03-310-0000 20-03-310-0000 20-03-310-0000 20-03-310-0000 20-03-310-0000 20-03-310-0000 20-03-310-0000 20-03-310-00000 20-03-310-0000 20-03-310-0000 20-03-310-0000 20-03-310-0000 20-03-310-0000 20-03-310-0000 20-03-310-0000 20-03-310-0000 20-03-310-0000 20-03-310-0000 20-03-310-0000 20-03-310-0000 20-03-310-0000 20-03-310-0000 20-03-310-0000 20-03-310-0000 20-03-310-00000 20-03-310-0000 20-03-310-0000 20-03-310-0000 20-03-310-0000 20-03-310-0000 20-03-310-0000 20-03-310-0000 20-03-310-0000 20-03-310-0000 20-03-310-0000 20-03-310-0000 20-03-310-0000 20-03-310-0000 20-03-310-0000 20-03-310-0000 20-03-310-0000 20-03-310-00000 20-03-310-0000 20-03-310-0000 20-03-310-0000 20-03-310-0000 20 | 3923 S DR MARTIN LUTHER KING JR DR 5340 S LOWE AVE 430 E 48TH PL 148 W SWANN ST 3706 S WABASH AVE 5337 S INDIANA AVE 4738 S ST LAWRENCE AVE 4451 S VINCENNES AVE 5451 S VINCENNES AVE 5464 S WENTWORTH AVE 5246 S CALUMET AVE 5246 S CALUMET AVE 5246 S CALUMET AVE 5245 C CALUMET AVE 5241 S SHIELDS AVE 4510 S VINCENNES AVE 4511 S SINELDS AVE 4512 S CALUMET AVE 4323 S CALUMET AVE 4324 S CALUMET AVE 4397 S CALUMET AVE 4497 S CALUMET AVE 4497 S CALUMET AVE 4498 S CALUMET AVE 4510 S CALUMET AVE 4510 S CALUMET AVE 4510 S PRINCETON AVE 4510 S CALUMET AVE 4511 S CALUMET AVE 4512 S SHELDS AVE 5500 S LA SALLE ST 5426 S SHELDS AVE 5501 S CALUMET AVE 4512 S CHAMPLAIN AVE 4513 S CHAMPLAIN AVE 4513 S CHAMPLAIN AVE 4514 S CALUMET AVE 4518 S CALUMET AVE 4518 S CALUMET AVE 4518 S CALUMET AVE 4524 S S LA SALLE ST 5659 S LA SALLE ST 5659 S LA SALLE ST 5654 S LA SALLE ST 5524 S CALUMET AVE 5525 S PRINCETON AVE 5405 S PRINCETON AVE | Owned by City | RM-5 RS-3 RM-5 RS-3 RM-5 RM-5 RM-5 RM-5 RM-5 RM-5 RM-5 RM-5 | 3 GRAND BOULEVARD 3 NEW CITY 3 GRAND BOULEVARD 3 FULLER PARK 3 DOUGLAS 3 WASHINGTON PARK 3 GRAND BOULEVARD 3 GRAND BOULEVARD 3 GRAND BOULEVARD 3 ENGLEWOOD 3 WASHINGTON PARK 3 GRAND BOULEVARD 4 GRAND BOULEVARD 5 GRAND BOULEVARD 6 GRAND BOULEVARD 7 ENGLEWOOD 7 FULLER PARK 7 FULLER PARK 7 GRAND BOULEVARD 7 GRAND BOULEVA | Partially Verified - Partially | |

| 20-03-418-022-0000 20-03-418-023-0000 | | | | | | |
|---------------------------------------------------------------------------------------------------------------------------------------------------------------------------------------------------------------------------------------------------------------------------------------------------------------------------------------------------------------------------------------------------------------------------------------------------------------------------------------------------------------------------------------------------------------------------------------------------------------------------------------------------------------------------------------------------------------------------------------------------------------------------------------------------------------------------------------------------------------------------------------------------------------------------------------------------------------------------------------------------------------------------------|-----------------------------------------------------------------------------------------------------------------------------------------------------------------------------------------------------------------------------------------------------------------------------------------------------------------------------------------------------------------------------------------------------------------------------------------------------------------------------------------------------------------------------------------------------------------------------------------------------------------------------------------------------------------------------------------------------------------------------------------------------------------------------------------------------------------------------------------------------------------------------------------------------------------------------------------------------------------------------|---------------------------------------------------------------------------------------------------------------------------------------------------------------------------------------------------------------------------------------------------------------------------------------------------------------------------------------------------------------------------------------------------------------------------------------------------------------------------------------------------------------------------------------------------------------------------------------------------------------------------------------------------------------------------------------------------------------------------------------------------------------------------------------------------------------------------------------------------------------------------------------------------------------------------------------------------------------------------------------------------------------------------------------------------------------------------------------------------------------------------------------------------------------------------------------------|------------------------------------------------------------------------------------------------------------------------------|-------------------------------------------------------------------------------------------------------------------------------------------------------------------------------------------------------------------------------------------------------------------------------------------------------------------------------------------------------------------------------------------------------------------------------------------------------------------------------------------------------------------------------------------------------------------------------------------------------------------------------------------------------------------------------------------------------------------------------------------------------------------------------------------------------------------------------------------------------------------------------------------------------------------------------------------------------------------------------------------------------------------------------------------------------------------------------------------------------------------------------------------------------------------------------------------------------------------------------------------------------------------------------------------------------------------------------------------------------------------------------------------------------------------------------------------------------------------------------------------------------------------------------------------------------------------------------------------------------------------------------------------------------------------------------------------------------------------------------------------------------------------------------------------------------------------------------------------------------------------------------------------------------------------------------------------------------------------------------------------------------------------------------------------------------------------------------------------------------------------------------|----------------------------------------------------------------------------------------------------------------------------------------------------------------------------------------------------------------------------------------------------------------------------------------------------------------------------------------------------------------------------------------------------------------------------------------------------------------------------------------------------------------------------------------------------------------------------------------------------------------------------------------------------------------------------------------------------------------------------------------------------------------------------------------------------------------------------------------------------------------------------------------------------------------------------------------------------------------------------------------------------------------------------------------------------------------------------------------------------------------------------------------------------------------------------------------------------------------------------------------------------------------------------------------------------------------------------------------------------------------------------------------------------------------------------------------------------------------------------------------------------------------------------------------------------------------------------------------------------------------------------------------|-----------------------|
| | 4533 S ST LAWRENCE AVE | Owned by City - | RT-4 | 3 GRAND BOULEVARD | Partially Verified - | _ |
| | 4535 S ST LAWRENCE AVE | Owned by City - | RT-4 | 3 GRAND BOULEVARD | Partially Verified - | _ |
| 20-03-407-014-0000 | 440 E 45TH ST | Owned by City - | RM-5 | 3 GRAND BOULEVARD | Partially Verified - | _ |
| 20-09-310-016-0000 | 5237 S UNION AVE | Owned by City - | RS-3 | 3 NEW CITY | Unverified - | _ |
| 20-09-303-019-0000 | 5137 S LOWE AVE | Owned by City - | RS-3 | 3 NEW CITY | Partially Verified - | _ |
| 20-10-200-017-0000 | 432 E 48TH ST | Owned by City - | RM-5 | 3 GRAND BOULEVARD | Partially Verified - | _ |
| 20-15-103-014-0000 | 225 E GARFIELD BLVD | Owned by City - | B1-2 | 3 WASHINGTON PARK | Unverified - | _ |
| 20-03-116-011-0000 | 4100 S CALUMET AVE | Owned by City - | RM-5 | 3 GRAND BOULEVARD | Partially Verified - | _ |
| 20-10-306-027-0000 | 5227 S CALUMET AVE | Owned by City - | RM-5 | 3 WASHINGTON PARK | Partially Verified - | _ |
| 20-16-204-020-0000 | 5625 S WENTWORTH AVE | Owned by City - | B3-1 | 3 ENGLEWOOD | Unverified - | |
| 20-09-414-030-0000 | 5400 S SHIELDS AVE | Owned by City - | RS-3 | 3 FULLER PARK | Unverified - | |
| 20-03-304-044-0000 | 4314 S CALUMET AVE | Owned by City - | RM-5 | 3 GRAND BOULEVARD | Partially Verified - | _ |
| 20-09-202-018-0000 | 4729 S PRINCETON AVE | Owned by City - | RS-3 | 3 FULLER PARK | Unverified - | _ |
| 20-16-206-077-0000 | 5634 S LAFAYETTE AVE | Owned by City - | RS-3 | 3 WASHINGTON PARK | Partially Verified - | _ |
| 20-10-122-013-0000 | 5020 S CALUMET AVE | Owned by City - | RM-5 | 3 GRAND BOULEVARD | Partially Verified - | |
| 20-10-314-016-0000 | 5412 S PRAIRIE AVE | Owned by City - | RM-5 | 3 WASHINGTON PARK | Partially Verified - | |
| 20-09-318-027-0000 | 5306 S LOWE AVE | Owned by City - | RS-3 | 3 NEW CITY | Unverified - | |
| 17-34-318-010-0000 | 3725 S GILES AVE | Owned by City - | RM-5 | 3 DOUGLAS | Partially Verified - | |
| 17-34-309-051-0000 | 3665 S INDIANA AVE | Owned by City - | RM-5 | 3 DOUGLAS | Partially Verified - | _ |
| 20-10-310-003-0000 | 5317 S MICHIGAN AVE | Owned by City - | RM-5 | 3 WASHINGTON PARK | Partially Verified - | _ |
| 20-09-201-072-0000 | 322 W 48TH PL | Owned by City - | RS-3 | 3 FULLER PARK | Partially Verified - | _ |
| 20-15-312-041-0000 | 3117 S STATE ST | Owned by City - | PD 1 | 3 DOUGLAS | Partially Verified - | _ |
| 20-10-302-009-0000 | 5147 S MICHIGAN AVE | Owned by City - | RM-5 | 3 WASHINGTON PARK | Partially Verified - | _ |
| 20-16-204-060-0000 | 5646 S LA SALLE ST | Owned by City - | B3-1 | 3 ENGLEWOOD | Unverified - | - |
| 17-34-321-018-0000 | 21 E 38TH ST | Owned by City - | C1-3 | 3 DOUGLAS | Unverified - | _ |
| 20-10-122-015-0000 | 5034 S CALUMET AVE | Owned by City - | RM-5 | 3 GRAND BOULEVARD | Partially Verified - | _ |
| 17-34-310-075-0000 | 3562 S GILES AVE | Owned by City - | RM-5 | 3 DOUGLAS | Partially Verified - | _ |
| 17-34-321-006-0000 | 3823 S STATE ST | Owned by City - | C1-3 | 3 DOUGLAS | Partially Verified - | _ |
| 20-10-305-024-0000 | 5161 S PRAIRIE AVE | Owned by City - | RM-5 | 3 WASHINGTON PARK | Partially Verified - | _ |
| 20-09-302-013-0000 | 5133 S UNION AVE | Owned by City - | RS-3 | 3 NEW CITY | Partially Verified - | _ |
| 20-10-304-050-0000 | 5252 S PRAIRIE AVE | Owned by City - | RM-5 | 3 WASHINGTON PARK | Partially Verified - | _ |
| 20-10-312-017-0000 | 306 E 54TH ST | Owned by City - | RM-5 | 3 WASHINGTON PARK | Partially Verified - | _ |
| 20-09-417-068-0000 | 5428 S WELLS ST | Owned by City - | RS-3 | 3 FULLER PARK | Partially Verified - | _ |
| 20-09-416-032-0000 | 5335 S SHIELDS AVE | Owned by City - | RS-3 | 3 FULLER PARK | Partially Verified - | _ |
| 17-34-323-014-0000 | 3805 S MICHIGAN AVE | Owned by City - | C1-3 | 3 DOUGLAS | Partially Verified - | _ |
| 20-10-305-041-0000 | 5230 S CALUMET AVE | Owned by City - | RM-5 | 3 WASHINGTON PARK | Partially Verified - | _ |
| 17-34-321-007-0000 | 3825 S STATE ST | Owned by City - | C1-3 | 3 DOUGLAS | Partially Verified - | - |
| 17-34-313-003-0000 | 3709 S STATE ST | Owned by City - | C1-3 | 3 DOUGLAS | Unverified - | _ |
| 20-03-108-015-0000 | 4006 S INDIANA AVE | Owned by City - | RM-5 | 3 GRAND BOULEVARD | Partially Verified - | _ |
| 20-09-401-023-0000 | 5158 S PRINCETON AVE | Owned by City - | RS-3 | 3 FULLER PARK | Unverified - | _ |
| 20-09-402-010-0000 | 5149 S PRINCETON AVE | Owned by City - | RS-3 | 3 FULLER PARK | Unverified - | - |
| 17-34-318-013-0000 | 3731 S GILES AVE | Owned by City - | RM-5 | 3 DOUGLAS | Partially Verified - | - |
| 20-10-123-013-0000 | 5035 S CALUMET AVE | Owned by City - | RM-5 | 3 GRAND BOULEVARD | Partially Verified - | - |
| 17-34-306-025-0000 | 35 E 36TH PL | Owned by City - | RM-5 | 3 DOUGLAS | Unverified - | - |
| 20-09-310-011-0000 | 5227 S UNION AVE | Owned by City - | RS-3 | 3 NEW CITY | Unverified - | - |
| 20-09-201-018-0000 | 4731 S SHIELDS AVE | Owned by City - | RS-3 | 3 FULLER PARK | Partially Verified - | - |
| 20-04-446-011-0000 | 150 W SWANN ST | Owned by City - | RS-3 | 3 FULLER PARK | Partially Verified - | - |
| 20-10-116-014-0000 | 4953 S PRAIRIE AVE | Owned by City - | RM-5 | 3 GRAND BOULEVARD | Partially Verified - | - |
| 20-16-206-013-0000 | 5521 S PERRY AVE | Owned by City - | RS-3 | 3 WASHINGTON PARK | Partially Verified - | - |
| 20-09-302-030-0000 | 5114 S LOWE AVE | Owned by City - | RS-3 | 3 NEW CITY | Unverified - | - |
| 17-34-306-036-0000 | 3662 S WABASH AVE | Owned by City - | RM-5 | 3 DOUGLAS | Unverified - | - |
| 20-09-318-004-0000 | 5307 S UNION AVE | Owned by City - | RS-3 | 3 NEW CITY | Unverified - | - |
| 20-09-303-015-0000 | 5129 S LOWE AVE | Owned by City - | RS-3 | 3 NEW CITY | Partially Verified - | - |
| 20-03-107-016-0000 | 4032 S MICHIGAN AVE | Owned by City - | B3-2 | 3 GRAND BOULEVARD | Partially Verified - | - |
| 20-03-220-023-0000 | 426 E 42ND PL | Owned by City - | RM-5 | 3 GRAND BOULEVARD | Partially Verified - | - |
| 20-10-306-009-0000 | 5137 S CALUMET AVE | Owned by City - | RM-5 | 3 WASHINGTON PARK | Partially Verified - | - |
| 20-10-200-016-0000 | 430 E 48TH ST | Owned by City - | RM-5 | 3 GRAND BOULEVARD | Partially Verified - | - |
| 20-09-414-046-0000 | 5434 S SHIELDS AVE | Owned by City - | RS-3 | 3 FULLER PARK | Partially Verified - | - |
| 20-16-205-002-0000 | 5527 S LA SALLE ST | Owned by City - | RS-3 | 3 ENGLEWOOD | Unverified - | - |
| 17-34-318-009-0000 | 3723 S GILES AVE | Owned by City - | RM-5 | 3 DOUGLAS | Partially Verified - | - |
| | 4343 S PRAIRIE AVE | Owned by City - | RM-5 | 3 GRAND BOULEVARD | Partially Verified - | - |
| 20-03-304-019-0000 | 1051 0 0011055011 1115 | | | | | |
| 20-09-212-031-0000 | 4951 S PRINCETON AVE | Owned by City - | RS-3 | 3 FULLER PARK | Unverified - | - |
| 20-09-212-031-0000 17-34-318-012-0000 | 3729 S GILES AVE | Owned by City - | RM-5 | 3 DOUGLAS | Partially Verified - | - |
| 20-09-212-031-0000 17-34-318-012-0000 20-03-422-022-0000 | 3729 S GILES AVE 4640 S VINCENNES AVE | Owned by City - Owned by City - | RM-5 RM-5 | 3 DOUGLAS 3 GRAND BOULEVARD | Partially Verified - Partially Verified - | - - - |
| 20-09-212-031-0000 17-34-318-012-0000 20-03-422-022-0000 17-34-322-042-0000 | 3729 S GILES AVE 4640 S VINCENNES AVE 3840 S MICHIGAN AVE | Owned by City - Owned by City - Owned by City - | RM-5 RM-5 C1-3 | 3 DOUGLAS 3 GRAND BOULEVARD 3 DOUGLAS | Partially Verified - Partially Verified - Unverified - | - - - |
| 20-09-212-031-0000 17-34-318-012-0000 20-03-422-022-0000 17-34-322-042-0000 20-16-200-036-0000 | 3729 S GILES AVE 4640 S VINCENNES AVE 3840 S MICHIGAN AVE 5560 S SHIELDS AVE | Owned by City - Owned by City - Owned by City - Owned by City - | RM-5 RM-5 C1-3 RS-3 | 3 DOUGLAS 3 GRAND BOULEVARD 3 DOUGLAS 3 ENGLEWOOD | Partially Verified - Partially Verified - Unverified - Partially Verified - | - - - - |
| 20-09-212-031-0000 17-34-318-012-0000 20-03-422-022-0000 17-34-322-042-0000 20-16-200-036-0000 20-10-306-008-0000 | 3729 S GILES AVE 4640 S VINCENNES AVE 3840 S MICHIGAN AVE 5560 S SHIELDS AVE 5135 S CALUMET AVE | Owned by City - | RM-5 RM-5 C1-3 RS-3 RM-5 | 3 DOUGLAS 3 GRAND BOULEVARD 3 DOUGLAS 3 ENGLEWOOD 3 WASHINGTON PARK | Partially Verified - Partially Verified - Unverified - Partially Verified - Partially Verified - | - - - - - |
| 20-09-212-031-0000 17-34-318-012-0000 20-03-422-002-0000 17-34-322-042-0000 20-16-200-036-0000 20-10-306-008-0000 20-09-201-023-0000 | 3729 S GILES AVE 4640 S VINCENNES AVE 3840 S MICHIGAN AVE 5560 S SHIELDS AVE 5135 S CALUMET AVE 4742 S PRINCETON AVE | Owned by City - | RM-5 RM-5 C1-3 RS-3 RM-5 RS-3 | 3 DOUGLAS 3 GRAND BOULEVARD 3 DOUGLAS 3 ENGLEWOOD 3 WASHINGTON PARK 3 FULLER PARK | Partially Verified - Partially Verified - Unverified - Partially Verified - Partially Verified - Partially Verified - | - - - - - |
| 20-09-212-031-0000 17-34-318-012-0000 20-03-422-022-0000 17-34-322-042-0000 20-16-200-036-0000 20-10-306-008-0000 20-09-201-023-0000 20-03-305-003-0000 | 3729 S GILES AVE 4640 S VINCENNES AVE 3840 S MICHIGAN AVE 5560 S SHIELDS AVE 5135 S CALUMET AVE 4742 S PRINCETON AVE 4317 S CALUMET AVE | Owned by City - | RM-5 RM-5 C1-3 RS-3 RM-5 RS-3 RM-5 | 3 DOUGLAS 3 GRAND BOULEVARD 3 DOUGLAS 3 ENGLEWOOD 3 WASHINGTON PARK 3 FULLER PARK 3 GRAND BOULEVARD | Partially Verified - Partially Verified - Unverified - Partially Verified - Partially Verified - Partially Verified - Partially Verified - | - |
| 20-09-212-031-0000 17-34-318-012-0000 20-03-422-022-0000 17-34-322-042-0000 20-16-200-036-0000 20-10-306-008-0000 20-09-201-023-0000 20-03-305-003-0000 20-03-102-016-0000 | 3729 S GILES AVE 4640 S VINCENNES AVE 3840 S MICHIGAN AVE 5560 S SHIELDS AVE 5135 S CALUMET AVE 4742 S PRINCETON AVE 4317 S CALUMET AVE 3928 S INDIANA AVE | Owned by City - | RM-5 RM-5 C1-3 RS-3 RM-5 RS-3 RM-5 RM-5 | 3 DOUGLAS 3 GRAND BOULEVARD 3 DOUGLAS 3 ENGLEWOOD 3 WASHINGTON PARK 3 FULLER PARK 3 GRAND BOULEVARD 3 GRAND BOULEVARD | Partially Verified - Partially Verified - Unverified - Partially Verified - | - |
| 20-09-212-031-0000 17-34-318-012-0000 20-03-422-022-0000 17-34-322-042-0000 20-16-200-036-0000 20-10-306-008-0000 20-09-201-023-0000 20-03-305-003-0000 20-03-102-016-0000 20-09-401-004-0000 | 3729 S GILES AVE 4640 S VINCENNES AVE 3840 S MICHIGAN AVE 5560 S SHIELDS AVE 5135 S CALUMET AVE 4742 S PRINCETON AVE 4317 S CALUMET AVE 3128 S INDIANA AVE 319 W 515T PL | Owned by City | RM-5 RM-5 C1-3 RS-3 RM-5 RS-3 RM-5 RM-5 | 3 DOUGLAS 3 GRAND BOULEVARD 3 DOUGLAS 3 ENGLEWOOD 3 WASHINGTON PARK 3 FULLER PARK 3 GRAND BOULEVARD 3 GRAND BOULEVARD 3 FULLER PARK | Partially Verified - Partially Verified - Unverified - Partially Verified - | - |
| 20-09-212-031-0000 17-34-318-012-0000 20-03-422-022-0000 17-34-322-042-0000 20-16-200-036-0000 20-10-306-008-0000 20-03-305-003-0000 20-03-305-003-0000 20-03-102-016-0000 20-09-401-004-0000 20-09-401-004-0000 20-09-212-032-0000 | 3729 S GILES AVE 4640 S VINCENNES AVE 3840 S MICHIGAN AVE 5560 S SHIELDS AVE 5135 S CALUMET AVE 4742 S PRINCETON AVE 4317 S CALUMET AVE 3928 S INDIANA AVE 319 W 51ST PL 4953 S PRINCETON AVE | Owned by City - | RM-5 RM-5 C1-3 RS-3 RM-5 RS-3 RM-5 RM-5 RS-3 RS-3 | 3 DOUGLAS 3 GRAND BOULEVARD 3 DOUGLAS 3 ENGLEWOOD 3 WASHINGTON PARK 3 FULLER PARK 3 GRAND BOULEVARD 3 GRAND BOULEVARD 3 FULLER PARK 3 FULLER PARK | Partially Verified - Partially Verified - Unverified - Partially Verified - Unverified - Unverified - | - |
| 20-09-212-031-0000 17-34-318-012-0000 20-03-422-022-0000 17-34-322-042-0000 20-16-200-036-0000 20-09-201-023-0000 20-09-201-023-0000 20-03-102-016-0000 20-09-401-004-0000 20-09-212-032-0000 20-09-211-049-0000 | 3729 S GILES AVE 4640 S VINCENNES AVE 3840 S MICHIGAN AVE 5560 S SHIELDS AVE 5135 S CALUMET AVE 4742 S PRINCETON AVE 4317 S CALUMET AVE 3928 S INDIANA AVE 319 W 515T PL 4953 S PRINCETON AVE 4950 S PRINCETON AVE | Owned by City | RM-5 RM-5 C1-3 RS-3 RM-5 RS-3 RM-5 RM-5 RS-3 RS-3 | 3 DOUGLAS 3 GRAND BOULEVARD 3 DOUGLAS 3 ENGLEWOOD 3 WASHINGTON PARK 3 FULLER PARK 3 GRAND BOULEVARD 3 GRAND BOULEVARD 3 FULLER PARK 3 FULLER PARK 3 FULLER PARK | Partially Verified - Partially Verified - Unverified - Partially Verified - Unverified - Unverified - Unverified - | - |
| 20-09-212-031-0000 17-34-318-012-0000 20-03-422-022-0000 17-34-322-042-0000 20-16-200-036-0000 20-09-201-023-0000 20-03-305-003-0000 20-03-102-016-0000 20-09-212-032-0000 20-09-212-032-0000 20-09-212-032-0000 20-09-211-049-0000 20-10-301-046-0000 | 3729 S GILES AVE 4640 S VINCENNES AVE 3840 S MICHIGAN AVE 5560 S SHIELDS AVE 5135 S CALUMET AVE 4742 S PRINCETON AVE 4317 S CALUMET AVE 3928 S INDIANA AVE 319 W 515T PL 4953 S PRINCETON AVE 4950 S PRINCETON AVE 5158 S MICHIGAN AVE | Owned by City | RM-5 RM-5 C1-3 RS-3 RM-5 RS-3 RM-5 RM-5 RS-3 RS-3 RS-3 RS-3 | 3 DOUGLAS 3 GRAND BOULEVARD 3 DOUGLAS 3 ENGLEWOOD 3 WASHINGTON PARK 3 FULLER PARK 3 GRAND BOULEVARD 3 GRAND BOULEVARD 3 FULLER PARK 3 WASHINGTON PARK | Partially Verified - Partially Verified - Unverified - Partially Verified - Unverified - Unverified - Unverified - Partially Verified - Partially Verified - Unverified - Partially Verified - | - |
| 20-09-212-031-0000 17-34-318-012-0000 20-03-422-022-0000 17-34-322-042-0000 20-16-200-036-0000 20-13-06-008-0000 20-03-305-003-0000 20-03-102-016-0000 20-03-102-016-0000 20-09-211-049-0000 20-09-211-049-0000 20-09-316-016-0000 20-03-316-016-0000 | 3729 S GILES AVE 4640 S VINCENNES AVE 4640 S VINCENNES AVE 4840 S MICHIGAN AVE 5560 S SHIELDS AVE 5135 S CALUMET AVE 4742 S PRINCETON AVE 4317 S CALUMET AVE 4328 S INDIANA AVE 319 W 5137 P L 4953 S PRINCETON AVE 4950 S PRINCETON AVE 4950 S PRINCETON AVE 45518 S MICHIGAN AVE 4502 S CALUMET AVE | Owned by City | RM-5 RM-5 C1-3 RS-3 RM-5 RS-3 RM-5 RM-5 RS-3 RS-3 RS-3 RM-5 RM-5 | 3 DOUGLAS 3 GRAND BOULEVARD 3 DOUGLAS 3 ENGLEWOOD 3 WASHINGTON PARK 3 FULLER PARK 3 GRAND BOULEVARD 3 GRAND BOULEVARD 3 FULLER PARK 3 FULLER PARK 3 FULLER PARK 3 WASHINGTON PARK 3 GRAND BOULEVARD | Partially Verified - Partially Verified - Unverified - Partially Verified - Unverified - Unverified - Unverified - Unverified - Partially Verified - | - |
| 20-09-212-031-0000 17-34-318-012-0000 17-34-318-012-0000 17-34-322-042-0000 20-16-200-036-0000 20-09-201-023-0000 20-09-201-023-0000 20-09-401-004-0000 20-09-212-032-0000 20-09-211-049-0000 20-10-301-046-0000 20-10-301-046-0000 20-09-316-016-0000 17-34-318-014-0000 | 3729 S GILES AVE 4640 S VINCENNES AVE 3840 S MICHIGAN AVE 5560 S SHIELDS AVE 5135 S CALUMET AVE 4742 S PRINCETON AVE 4317 S CALUMET AVE 3928 S INDIANA AVE 319 W 51ST PL 4953 S PRINCETON AVE 4950 S PRINCETON AVE 5158 S MICHIGAN AVE 4502 S CALUMET AVE 3733 S GILES AVE | Owned by City | RM-5 RM-5 C1-3 RS-3 RM-5 RM-5 RM-5 RM-5 RS-3 RS-3 RM-5 RM-5 RM-5 | 3 DOUGLAS 3 GRAND BOULEVARD 3 DOUGLAS 3 ENGLEWOOD 3 WASHINGTON PARK 3 FULLER PARK 3 GRAND BOULEVARD 3 GRAND BOULEVARD 3 FULLER PARK 3 FULLER PARK 3 FULLER PARK 3 WASHINGTON PARK 3 GRAND BOULEVARD 3 GRAND BOULEVARD | Partially Verified - Partially Verified - Unverified - Partially Verified - Unverified - Unverified - Partially Verified - | - |
| 20-09-212-031-0000 17-34-318-012-0000 20-03-422-022-0000 17-34-322-042-0000 20-16-200-036-0000 20-09-201-023-0000 20-03-305-003-0000 20-09-210-030-0000 20-09-212-032-0000 20-09-212-032-0000 20-09-316-010-0000 20-09-316-010-0000 20-09-316-016-0000 20-09-316-016-0000 20-03-316-016-0000 20-03-316-016-0000 20-03-109-03-0000 | 3729 S GILES AVE 4640 S VINCENNES AVE 3840 S MICHIGAN AVE 5560 S SHIELDS AVE 5135 S CALUMET AVE 4742 S PRINCETON AVE 4317 S CALUMET AVE 3928 S INDIANA AVE 319 W 515T PL 4953 S PRINCETON AVE 4950 S PRINCETON AVE 4502 S CALUMET AVE 4502 S CALUMET AVE 4502 S CALUMET AVE 4503 S GILES AVE 4015 S INDIANA AVE | Owned by City | RM-5 RM-5 C1-3 RS-3 RM-5 RS-3 RM-5 RS-3 RS-3 RM-5 RM-5 RM-5 RM-5 RM-5 | 3 DOUGLAS 3 GRAND BOULEVARD 3 DOUGLAS 3 ENGLEWOOD 3 WASHINGTON PARK 3 FULLER PARK 3 GRAND BOULEVARD 3 GRAND BOULEVARD 3 FULLER PARK 3 FULLER PARK 4 FULLER PARK 5 FULLER PARK 5 GRAND BOULEVARD 6 GRAND BOULEVARD 7 DOUGLAS | Partially Verified - Partially Verified - Unverified - Partially Verified - Unverified - Unverified - Unverified - Partially Verified - Unverified - Unverified - | - |
| 20-09-212-031-0000 17-34-318-012-0000 20-03-422-022-0000 17-34-322-042-0000 20-16-200-036-0000 20-03-0000 20-03-05-003-0000 20-03-102-016-0000 20-03-102-016-0000 20-09-211-049-0000 20-09-211-049-0000 20-09-316-010-0000 20-03-316-016-0000 17-34-318-014-0000 20-03-109-003-0000 20-03-109-003-0000 | 3729 S GILES AVE 4640 S VINCENNES AVE 4640 S VINCENNES AVE 4640 S VINCENNES AVE 5560 S SHIELDS AVE 5185 S CALUMET AVE 4742 S PRINCETON AVE 4317 S CALUMET AVE 43217 S CALUMET AVE 4328 S INDIANA AVE 319 W 5157 PL 4953 S PRINCETON AVE 4950 S PRINCETON AVE 5158 S MICHIGAN AVE 4502 S CALUMET AVE 3733 S GILES AVE 4015 S INDIANA AVE 5341 S PRAIRIE AVE | Owned by City | RM-5 RM-5 C1-3 RS-3 RM-5 RM-5 RM-5 RS-3 RS-3 RS-3 RM-5 RM-5 RM-5 RM-5 | 3 DOUGLAS 3 GRAND BOULEVARD 3 DOUGLAS 3 ENGLEWOOD 3 WASHINGTON PARK 3 FULLER PARK 3 GRAND BOULEVARD 3 GRAND BOULEVARD 3 FULLER PARK 3 FULLER PARK 3 FULLER PARK 3 FULLER PARK 3 GRAND BOULEVARD 3 WASHINGTON PARK 3 GRAND BOULEVARD 3 DOUGLAS 3 GRAND BOULEVARD 3 WASHINGTON PARK | Partially Verified - Partially Verified - Unverified - Partially Verified - Unverified - Unverified - Partially Verified - | - |
| 20-09-212-031-0000 17-34-318-012-0000 20-03-422-022-0000 17-34-322-042-0000 20-16-200-036-0000 20-09-201-023-0000 20-09-201-023-0000 20-09-401-004-0000 20-09-212-032-0000 20-09-211-049-0000 20-10-301-046-0000 20-10-301-046-0000 20-10-318-014-0000 20-10-312-013-0000 20-10-312-013-0000 20-10-312-013-0000 20-10-312-013-0000 20-03-109-003-0000 20-03-109-003-0000 20-03-09-0000 | 3729 S GILES AVE 4640 S VINCENNES AVE 3840 S MICHIGAN AVE 5560 S SHIELDS AVE 5135 S CALUMET AVE 4742 S PRINCETON AVE 4317 S CALUMET AVE 3928 S INDIANA AVE 319 W 51ST PL 4953 S PRINCETON AVE 4950 S PRINCETON AVE 4950 S PRINCETON AVE 5158 S MICHIGAN AVE 4502 S CALUMET AVE 3733 S GILES AVE 4015 S INDIANA AVE 5311 S PRAIRIE AVE 4314 S VERNON AVE | Owned by City | RM-5 RM-5 C1-3 RS-3 RM-5 RM-5 RM-5 RS-3 RS-3 RM-5 RM-5 RM-5 RM-5 RM-5 RM-5 | 3 DOUGLAS 3 GRAND BOULEVARD 3 DOUGLAS 3 ENGLEWOOD 3 WASHINGTON PARK 3 FULLER PARK 3 GRAND BOULEVARD 3 FAND BOULEVARD 3 FULLER PARK 3 FULLER PARK 3 FULLER PARK 3 WASHINGTON PARK 3 GRAND BOULEVARD 3 DOUGLAS 3 GRAND BOULEVARD 3 DOUGLAS 3 WASHINGTON PARK 3 GRAND BOULEVARD 3 WASHINGTON PARK 3 WASHINGTON PARK 3 GRAND BOULEVARD 3 WASHINGTON PARK 3 GRAND BOULEVARD | Partially Verified - Unverified - Unverified - Partially Verified - | |
| 20-09-212-031-0000 17-34-318-012-0000 20-03-422-022-0000 17-34-322-042-0000 20-16-200-036-0000 20-09-201-023-0000 20-03-305-003-0000 20-09-201-03-0000 20-09-212-032-0000 20-09-212-032-0000 20-09-213-031-046-0000 20-03-136-016-0000 20-03-136-016-0000 20-03-109-03-0000 20-10-312-013-0000 20-10-312-013-0000 20-10-312-013-0000 20-10-312-013-0000 20-10-207-023-0000 | 3729 S GILES AVE 4640 S VINCENNES AVE 3840 S MICHIGAN AVE 5560 S SHIELDS AVE 5135 S CALUMET AVE 4742 S PRINCETON AVE 4317 S CALUMET AVE 3928 S INDIANA AVE 319 W 515T PL 4953 S PRINCETON AVE 4950 S PRINCETON AVE 5158 S MICHIGAN AVE 5158 S MICHIGAN AVE 5450 S CALUMET AVE 4502 S CALUMET AVE 4502 S CALUMET AVE 4503 S GILES AVE 4015 S INDIANA AVE 5341 S PRAIRIE AVE 4314 S VERNON AVE 5609 S LAFAYETTE AVE | Owned by City | RM-5 RM-5 C1-3 RS-3 RM-5 RS-3 RM-5 RS-3 RS-3 RM-5 RM-5 RM-5 RM-5 RM-5 RM-5 RM-5 | 3 DOUGLAS 3 GRAND BOULEVARD 3 DOUGLAS 3 ENGLEWOOD 3 WASHINGTON PARK 3 FULLER PARK 3 GRAND BOULEVARD 3 GRAND BOULEVARD 3 FULLER PARK 4 FULLER PARK 5 FULLER PARK 5 FULLER PARK 6 WASHINGTON PARK 7 GRAND BOULEVARD 7 DOUGLAS 8 GRAND BOULEVARD 9 GRAND BOULEVARD 9 WASHINGTON PARK | Partially Verified - Partially Verified - Unverified - Partially Verified - Unverified - Unverified - Partially Verified - | - |
| 20-09-212-031-0000 17-34-318-012-0000 17-34-318-012-0000 20-03-422-022-0000 17-34-322-042-0000 20-16-200-036-0000 20-09-201-023-0000 20-03-102-016-0000 20-09-401-004-0000 20-09-211-032-0000 20-09-211-049-0000 20-103-105-016-0000 17-34-318-014-0000 17-34-318-014-0000 20-03-3109-003-0000 20-03-3109-003-0000 20-03-400-021-0000 20-03-400-021-0000 20-03-400-021-0000 20-03-400-021-0000 20-03-400-021-0000 20-03-400-021-0000 20-03-400-021-0000 | 3729 S GILES AVE 4640 S VINCENNES AVE 4640 S VINCENNES AVE 4640 S VINCENNES AVE 5560 S SHIELDS AVE 5135 S CALUMET AVE 4742 S PRINCETON AVE 4317 S CALUMET AVE 4317 S CALUMET AVE 4318 S INDIANA AVE 319 W 5157 PL 4953 S PRINCETON AVE 4950 S PRINCETON AVE 4950 S PRINCETON AVE 5158 S MICHIGAN AVE 4502 S CALUMET AVE 3733 S GILES AVE 4015 S INDIANA AVE 5341 S PRAIRIE AVE 4314 S VERNON AVE 5609 S LAFAYETTE AVE 631 E 45TH ST | Owned by City | RM-5 RM-5 RM-5 RS-3 RS-3 RM-5 RM-5 RM-5 RS-3 RS-3 RM-5 RM-5 RM-5 RM-5 RM-5 RM-5 RM-5 RM-5 | 3 DOUGLAS 3 GRAND BOULEVARD 3 DOUGLAS 3 ENGLEWOOD 3 WASHINGTON PARK 3 FULLER PARK 3 GRAND BOULEVARD 3 GRAND BOULEVARD 3 FULLER PARK 3 FULLER PARK 3 FULLER PARK 3 FULLER PARK 3 GRAND BOULEVARD 3 DOUGLAS 5 GRAND BOULEVARD 3 WASHINGTON PARK 3 GRAND BOULEVARD | Partially Verified - Partially Verified - Unverified - Partially Verified - Unverified - Unverified - Partially Verified - | - |
| 20-09-212-031-0000 17-34-318-012-0000 17-34-318-012-0000 20-13-22-042-0000 20-13-20-42-0000 20-13-20-20-0000 20-09-201-023-0000 20-09-201-023-0000 20-09-212-032-0000 20-09-212-032-0000 20-09-211-049-0000 20-10-301-046-0000 20-10-311-041-0000 20-10-311-041-0000 20-10-311-041-0000 20-10-311-041-0000 20-10-311-041-0000 20-10-312-013-0000 20-10-312-013-0000 20-10-207-023-0000 20-10-301-0000 20-10-111-012-00000 20-10-111-012-00000 | 3729 S GILES AVE 4640 S VINCENNES AVE 4640 S VINCENNES AVE 4640 S VINCENNES AVE 5560 S SHIELDS AVE 5135 S CALUMET AVE 4742 S PRINCETON AVE 4317 S CALUMET AVE 319 W 51ST PL 4953 S PRINCETON AVE 4950 S PRINCETON AVE 4950 S PRINCETON AVE 4502 S CALUMET AVE 4502 S CALUMET AVE 4502 S CALUMET AVE 4502 S GILES AVE 4015 S INDIANA AVE 5418 S MICHIGAN AVE 5418 S WERNON AVE 5609 S LAFAVETTE AVE 5618 E 45TH ST 4837 S CALUMET AVE | Owned by City | RM-5 RM-5 RM-5 RS-3 RM-5 RS-3 RM-5 RS-3 RM-5 RS-3 RS-3 RS-3 RM-5 RM-5 RM-5 RM-5 RM-5 RM-5 RM-5 RM-5 | 3 DOUGLAS 3 GRAND BOULEVARD 3 DOUGLAS 3 ENGLEWOOD 3 WASHINGTON PARK 3 FULLER PARK 3 GRAND BOULEVARD 3 FAND BOULEVARD 3 FULLER PARK 3 GRAND BOULEVARD 3 DOUGLAS 3 GRAND BOULEVARD 3 DOUGLAS 3 GRAND BOULEVARD 3 WASHINGTON PARK 3 GRAND BOULEVARD 3 GRAND BOULEVARD 3 GRAND BOULEVARD 3 GRAND BOULEVARD | Partially Verified - | - |
| 20-09-212-031-0000 17-34-318-012-0000 17-34-318-012-0000 20-03-422-022-0000 17-34-322-042-0000 20-16-200-036-0000 20-09-201-023-0000 20-03-102-016-0000 20-09-401-004-0000 20-09-211-032-0000 20-09-211-049-0000 20-103-105-016-0000 17-34-318-014-0000 17-34-318-014-0000 20-03-3109-003-0000 20-03-3109-003-0000 20-03-400-021-0000 20-03-400-021-0000 20-03-400-021-0000 20-03-400-021-0000 20-03-400-021-0000 20-03-400-021-0000 20-03-400-021-0000 | 3729 S GILES AVE 4640 S VINCENNES AVE 4640 S VINCENNES AVE 4640 S VINCENNES AVE 5560 S SHIELDS AVE 5135 S CALUMET AVE 4742 S PRINCETON AVE 4317 S CALUMET AVE 4317 S CALUMET AVE 4318 S INDIANA AVE 319 W 5157 PL 4953 S PRINCETON AVE 4950 S PRINCETON AVE 4950 S PRINCETON AVE 5158 S MICHIGAN AVE 4502 S CALUMET AVE 3733 S GILES AVE 4015 S INDIANA AVE 5341 S PRAIRIE AVE 4314 S VERNON AVE 5609 S LAFAYETTE AVE 631 E 45TH ST | Owned by City | RM-5 RM-5 RM-5 RS-3 RS-3 RM-5 RM-5 RM-5 RS-3 RS-3 RM-5 RM-5 RM-5 RM-5 RM-5 RM-5 RM-5 RM-5 | 3 DOUGLAS 3 GRAND BOULEVARD 3 DOUGLAS 3 ENGLEWOOD 3 WASHINGTON PARK 3 FULLER PARK 3 GRAND BOULEVARD 3 GRAND BOULEVARD 3 FULLER PARK 3 FULLER PARK 3 FULLER PARK 3 FULLER PARK 3 GRAND BOULEVARD 3 DOUGLAS 5 GRAND BOULEVARD 3 WASHINGTON PARK 3 GRAND BOULEVARD | Partially Verified - Partially Verified - Unverified - Partially Verified - Unverified - Unverified - Partially Verified - | - |
| 20-9-212-031-0000 17-34-318-012-0000 17-34-318-012-0000 20-13-22-022-0000 17-34-322-042-0000 20-16-200-036-0000 20-09-201-023-0000 20-09-301-003-0000 20-09-401-004-0000 20-09-211-049-0000 20-09-211-049-0000 20-10-301-046-0000 17-34-318-014-0000 17-34-318-014-0000 20-03-316-0000 20-03-316-0000 20-03-316-0000 20-03-316-0000 20-03-316-0000 20-03-310-0000 20-03-310-0000 20-03-310-0000 20-03-310-0000 20-03-310-0000 20-03-310-0000 20-03-310-0000 20-03-310-0000 20-03-310-0000 20-03-310-0000 20-03-310-0000 20-03-310-0000 20-03-310-0000 20-03-310-0000 20-03-310-0000 20-03-310-0000 | 3729 S GILES AVE 4640 S VINCENNES AVE 4640 S VINCENNES AVE 4640 S VINCENNES AVE 5560 S SHIELDS AVE 5135 S CALUMET AVE 4742 S PRINCETON AVE 4317 S CALUMET AVE 4317 S CALUMET AVE 4318 S PRINCETON AVE 4950 S PRINCETON AVE 4950 S PRINCETON AVE 4950 S PRINCETON AVE 4502 S CALUMET AVE 4733 S GILES AVE 4015 S INDIANA AVE 5341 S PRAIRIE AVE 4314 S VERNON AVE 5361 E 45TH ST 4837 S CALUMET AVE 4739 S PRAIRIE AVE 4413 S VABASH AVE | Owned by City | RM-5 RM-5 RM-5 RS-3 RS-3 RM-5 RS-3 RM-5 RM-5 RS-3 RS-3 RM-5 RM-5 RM-5 RM-5 RM-5 RM-5 RM-5 RM-5 | 3 DOUGLAS 3 GRAND BOULEVARD 3 DOUGLAS 3 ENGLEWOOD 3 WASHINGTON PARK 3 FULLER PARK 3 GRAND BOULEVARD 3 GRAND BOULEVARD 3 FULLER PARK 3 GRAND BOULEVARD 3 WASHINGTON PARK 3 GRAND BOULEVARD | Partially Verified - Partially Verified - Unverified - Partially Verified - Unverified - Unverified - Partially Verified - | - |
| 20-09-212-031-0000 17-34-318-012-0000 20-03-422-022-0000 17-34-322-042-0000 20-16-200-036-0000 20-19-201-023-0000 20-03-305-003-0000 20-03-102-016-0000 20-09-212-032-0000 20-09-211-049-0000 20-03-106-0000 20-03-106-0000 20-03-106-0000 20-03-109-03-0000 20-10-312-013-0000 20-10-312-013-0000 20-10-312-013-0000 20-10-312-013-0000 20-10-314-012-0000 20-10-111-029-0000 20-10-111-029-0000 20-10-111-029-0000 20-10-111-029-0000 | 3729 S GILES AVE 4640 S VINCENNES AVE 3840 S MICHIGAN AVE 5560 S SHIELDS AVE 5135 S CALUMET AVE 4742 S PRINCETON AVE 4317 S CALUMET AVE 3928 S INDIANA AVE 319 W 515T PL 4953 S PRINCETON AVE 4950 S PRINCETON AVE 4950 S PRINCETON AVE 5158 S MICHIGAN AVE 530 S CALUMET AVE 4502 S CALUMET AVE 3733 S GILES AVE 4015 S INDIANA AVE 5341 S PRAIRIE AVE 631 E 45TH ST 4837 S CALUMET AVE 4739 S PRAIRIE AVE 4739 S PRAIRIE AVE | Owned by City | RM-5 RM-5 RM-5 RM-5 RS-3 RM-5 RS-3 RM-5 RS-3 RS-3 RS-3 RS-3 RS-3 RS-3 RM-5 RM-5 RM-5 RM-5 RM-5 RM-5 RM-5 RM-5 | 3 DOUGLAS 3 GRAND BOULEVARD 3 DOUGLAS 3 ENGLEWOOD 3 WASHINGTON PARK 3 FULLER PARK 3 GRAND BOULEVARD 3 FULLER PARK 3 GRAND BOULEVARD 3 DOUGLAS 5 GRAND BOULEVARD 3 WASHINGTON PARK 4 GRAND BOULEVARD 5 WASHINGTON PARK 5 GRAND BOULEVARD 6 GRAND BOULEVARD 7 GRAND BOULEVARD 7 GRAND BOULEVARD 8 GRAND BOULEVARD 9 GRAND BOULEVARD 9 GRAND BOULEVARD 1 GRAND BOULEVARD | Partially Verified - Partially Verified - Unverified - Partially Verified - Unverified - Unverified - Partially Verified - | - |
| 20-09-212-031-0000 17-34-318-012-0000 20-03-422-022-0000 17-34-322-042-0000 20-16-200-036-0000 20-09-201-023-0000 20-09-201-023-0000 20-09-401-004-0000 20-09-211-049-0000 20-09-211-049-0000 20-10-301-046-0000 20-10-301-046-0000 20-10-316-016-0000 17-34-318-014-0000 20-03-316-016-0000 20-03-109-003-0000 20-10-312-013-0000 20-03-418-012-0000 20-10-111-029-0000 20-10-110-029-0000 20-10-110-029-0000 20-10-110-029-0000 20-10-110-03-00000 20-10-110-03-00000 20-10-307-007-00000 20-10-307-007-00000 20-10-307-007-00000 21-33-306-028-00000 21-33-306-028-00000 21-33-306-028-00000 | 3729 S GILES AVE 4640 S VINCENNES AVE 3840 S MICHIGAN AVE 5560 S SHIELDS AVE 5135 S CALUMET AVE 4742 S PRINCETON AVE 4317 S CALUMET AVE 3132 S INDIANA AVE 313 W 51ST PL 4953 S PRINCETON AVE 4950 S PRINCETON AVE 4950 S PRINCETON AVE 4502 S CALUMET AVE 4502 S CALUMET AVE 4502 S CALUMET AVE 4503 S CALUMET AVE 4503 S CALUMET AVE 5341 S PRAIRIE AVE 4314 S VERNON AVE 5609 S LAFAVETTE AVE 631E 4 STH ST 4837 S CALUMET AVE 4739 S PRAIRIE AVE 4739 S PRAIRIE AVE 4739 S PRAIRIE AVE 4739 S PRAIRIE AVE | Owned by City | RM-5 RM-5 RM-5 RM-5 RS-3 RM-5 RS-3 RM-5 RS-3 RS-3 RS-3 RS-3 RM-5 RM-5 RM-5 RM-5 RM-5 RM-5 RM-5 RM-5 | 3 DOUGLAS 3 GRAND BOULEVARD 3 DOUGLAS 3 ENGLEWOOD 3 WASHINGTON PARK 3 GRAND BOULEVARD 3 GRAND BOULEVARD 3 FULLER PARK 3 WASHINGTON PARK 3 GRAND BOULEVARD 3 OUGLAS 3 GRAND BOULEVARD 3 WASHINGTON PARK 4 GRAND BOULEVARD 3 WASHINGTON PARK 5 GRAND BOULEVARD 6 GRAND BOULEVARD 7 GRAND BOULEVARD | Partially Verified - Unverified - Partially Verified - | - |
| 20-09-212-031-0000 17-34-318-012-0000 17-34-318-012-0000 20-03-422-022-0000 17-34-322-042-0000 20-16-200-036-0000 20-09-201-023-0000 20-03-305-003-0000 20-09-201-03-0000 20-09-212-032-0000 20-09-211-049-0000 20-09-211-049-0000 20-10-301-046-0000 20-03-316-016-0000 20-03-316-016-0000 20-03-109-003-0000 20-10-312-013-0000 20-10-312-013-0000 20-10-312-013-0000 20-03-418-012-0000 20-10-104-008-0000 20-03-307-007-0000 21-34-34-36-028-0000 20-03-340-012-015-0000 | 3729 S GILES AVE 4640 S VINCENNES AVE 4640 S VINCENNES AVE 4640 S VINCENNES AVE 5560 S SHIELDS AVE 5135 S CALUMET AVE 4742 S PRINCETON AVE 4317 S CALUMET AVE 3928 S INDIANA AVE 319 W 515T PL 4953 S PRINCETON AVE 4950 S PRINCETON AVE 4950 S PRINCETON AVE 4502 S CALUMET AVE 3733 S GILES AVE 4015 S INDIANA AVE 5341 S PRAIRIE AVE 4314 S VERNON AVE 5341 S PRAIRIE AVE 631 E 45TH ST 4837 S CALUMET AVE 4739 S PRAIRIE AVE 4413 S WABASH AVE 4413 S WABASH AVE 4642 S WABASH AVE 3642 S WABASH AVE | Owned by City | RM-5 RM-5 RM-5 RM-5 RS-3 RM-5 RS-3 RM-5 RS-3 RM-5 RS-3 RS-3 RM-5 RM-5 RM-5 RM-5 RM-5 RM-5 RM-5 RM-5 | 3 DOUGLAS 3 GRAND BOULEVARD 3 DOUGLAS 3 ENGLEWOOD 3 WASHINGTON PARK 3 FULLER PARK 3 GRAND BOULEVARD 3 FULLER PARK 3 GRAND BOULEVARD 3 WASHINGTON PARK 4 GRAND BOULEVARD 5 WASHINGTON PARK 6 GRAND BOULEVARD 7 WASHINGTON PARK 7 GRAND BOULEVARD 8 GRAND BOULEVARD 9 WASHINGTON PARK 9 GRAND BOULEVARD 9 GRAND BOULEVARD 1 GRAND BOULEVARD 1 GRAND BOULEVARD 1 GRAND BOULEVARD 2 GRAND BOULEVARD 3 GRAND BOULEVARD 3 GRAND BOULEVARD 4 GRAND BOULEVARD 5 GRAND BOULEVARD 5 GRAND BOULEVARD 6 GRAND BOULEVARD 7 GRAND BOULEVARD | Partially Verified - Partially Verified - Unverified - Partially Verified - Unverified - Unverified - Partially Verified - | - |
| 20-9-212-031-0000 17-34-318-012-0000 17-34-318-012-0000 20-13-22-022-0000 17-34-322-042-0000 20-16-200-036-0000 20-09-201-023-0000 20-09-301-020-0000 20-09-401-004-0000 20-09-211-049-0000 20-09-211-049-0000 20-10-301-046-0000 17-34-318-014-0000 20-03-316-016-0000 17-34-318-014-0000 20-03-316-016-0000 20-03-316-016-0000 20-03-316-016-0000 20-03-316-016-0000 20-03-3109-003-0000 20-10-101-0000 20-10-101-0000 20-10-11-029-0000 20-10-114-029-0000 20-10-114-029-0000 20-10-114-029-0000 20-10-104-008-0000 20-03-307-007-0000 17-34-306-028-0000 20-03-102-015-0000 | 3729 S GILES AVE 4640 S VINCENNES AVE 4640 S VINCENNES AVE 4640 S VINCENNES AVE 5560 S SHIELDS AVE 5135 S CALUMET AVE 4742 S PRINCETON AVE 4317 S CALUMET AVE 3928 S INDIANA AVE 319 W 5157 PL 4953 S PRINCETON AVE 4950 S PRINCETON AVE 4950 S PRINCETON AVE 4502 S CALUMET AVE 3733 S GILES AVE 4015 S INDIANA AVE 5341 S PRAIRIE AVE 4314 S VERNON AVE 5361 E 45TH ST 4837 S CALUMET AVE 4314 S VERNON AVE 631 E 45TH ST 4837 S CALUMET AVE 4413 S WABASH AVE 4642 S WABASH AVE 4642 S WABASH AVE 4622 S WABASH AVE 5622 S WABASH AVE 5621 S PRAIRIE AVE | Owned by City | RM-5 RM-5 RM-5 RS-3 RS-3 RM-5 RM-5 RM-5 RS-3 RS-3 RM-5 RM-5 RM-5 RM-5 RM-5 RM-5 RM-5 RM-5 | 3 DOUGLAS 3 GRAND BOULEVARD 3 DOUGLAS 3 ENGLEWOOD 3 WASHINGTON PARK 3 FULLER PARK 3 GRAND BOULEVARD 3 GRAND BOULEVARD 3 FULLER PARK 3 GRAND BOULEVARD 3 WASHINGTON PARK 3 GRAND BOULEVARD 3 WASHINGTON PARK 3 GRAND BOULEVARD 3 WASHINGTON PARK 3 GRAND BOULEVARD | Partially Verified - Partially Verified - Unverified - Partially Verified - Unverified - Partially Verified - | - |
| 20-09-212-031-0000 17-34-318-012-0000 17-34-318-012-0000 20-16-200-036-0000 20-16-200-036-0000 20-09-201-023-0000 20-09-201-023-0000 20-09-401-004-0000 20-09-401-004-0000 20-09-211-049-0000 20-10-301-046-0000 20-10-301-046-0000 20-10-316-016-0000 17-34-318-014-0000 20-03-316-016-0000 20-03-316-016-0000 20-03-316-016-0000 20-03-316-016-0000 20-03-316-016-0000 20-03-316-0000 20-03-316-0000 20-03-316-0000 20-03-316-0000 20-03-316-0000 20-03-316-0000 20-03-316-0000 20-03-316-0000 20-03-316-0000 20-03-316-0000 | 3729 S GILES AVE 4640 S VINCENNES AVE 4640 S VINCENNES AVE 4640 S SHIELDS AVE 5560 S SHIELDS AVE 5135 S CALUMET AVE 4742 S PRINCETON AVE 4317 S CALUMET AVE 3928 S INDIANA AVE 319 W 515T PL 4953 S PRINCETON AVE 4950 S PRINCETON AVE 4950 S PRINCETON AVE 4502 S CALUMET AVE 4502 S CALUMET AVE 4502 S CALUMET AVE 4503 S CALUMET AVE 4503 S CALUMET AVE 4504 S CALUMET AVE 4505 S INDIANA AVE 5609 S LAFAYETTE AVE 631 E 45TH ST 4837 S CALUMET AVE 4739 S PRAIRIE AVE 4413 S WABASH AVE 3926 S INDIANA AVE 5021 S PRAIRIE AVE 5255 S INDIANA AVE | Owned by City | RM-5 RM-5 RM-5 RM-5 RS-3 RM-5 RS-3 RM-5 RS-3 RS-3 RS-3 RM-5 RM-5 RM-5 RM-5 RM-5 RM-5 RM-5 RM-5 | 3 DOUGLAS 3 GRAND BOULEVARD 3 DOUGLAS 3 ENGLEWOOD 3 WASHINGTON PARK 3 FULLER PARK 3 GRAND BOULEVARD 3 GRAND BOULEVARD 3 FULLER PARK 3 GRAND BOULEVARD 3 WASHINGTON PARK 3 GRAND BOULEVARD 3 WASHINGTON PARK 3 GRAND BOULEVARD 3 WASHINGTON PARK 3 GRAND BOULEVARD | Partially Verified - Unverified - Partially Verified - | - |
| 20-09-212-031-0000 17-34-318-012-0000 17-34-318-012-0000 20-03-422-022-0000 17-34-322-042-0000 20-16-200-036-0000 20-09-201-023-0000 20-03-305-003-0000 20-09-212-032-0000 20-09-212-032-0000 20-09-212-032-0000 20-09-212-032-0000 20-09-212-032-0000 20-03-109-0000 20-10-301-046-0000 20-03-109-003-0000 20-10-312-013-0000 20-10-312-013-0000 20-10-312-013-0000 20-10-312-013-0000 20-10-312-013-0000 20-10-312-013-0000 20-10-104-008-0000 20-10-104-008-0000 20-10-104-008-0000 20-10-104-008-0000 20-10-122-004-0000 20-09-310-002-00000 20-09-310-002-00000 20-09-310-002-00000 | 3729 S GILES AVE 4640 S VINCENNES AVE 4640 S VINCENNES AVE 4640 S VINCENNES AVE 5560 S SHIELDS AVE 5135 S CALUMET AVE 4742 S PRINCETON AVE 4317 S CALUMET AVE 3928 S INDIANA AVE 319 W 515T PL 4953 S PRINCETON AVE 4950 S PRINCETON AVE 4950 S PRINCETON AVE 5158 S MICHIGAN AVE 5361 S GILES AVE 4502 S CALUMET AVE 3733 S GILES AVE 4501 S FARIRIE AVE 4314 S VERNON AVE 5609 S LAFAYETTE AVE 631 E 45TH ST 4837 S CALUMET AVE 4739 S PRAIRIE AVE 4413 S WABASH AVE 4413 S WABASH AVE 4612 S WABASH AVE 5021 S PRAIRIE AVE | Owned by City | RM-5 RM-5 RM-5 RM-5 RM-5 RM-5 RM-5 RM-5 | 3 DOUGLAS 3 GRAND BOULEVARD 3 DOUGLAS 3 ENGLEWOOD 3 WASHINGTON PARK 3 FULLER PARK 3 GRAND BOULEVARD 3 FULLER PARK 3 GRAND BOULEVARD 3 DOUGLAS 5 GRAND BOULEVARD 3 WASHINGTON PARK 4 GRAND BOULEVARD 5 GRAND BOULEVARD 6 GRAND BOULEVARD 7 GRAND BOULEVARD 8 GRAND BOULEVARD 9 GRAND BOULEVARD 9 GRAND BOULEVARD 10 GRAND BOULEVARD 11 GRAND BOULEVARD 12 GRAND BOULEVARD 13 GRAND BOULEVARD 13 GRAND BOULEVARD 14 GRAND BOULEVARD 15 GRAND BOULEVARD 16 GRAND BOULEVARD 17 GRAND BOULEVARD 18 GRAND BOULEVARD | Partially Verified - | - |
| 20-9-212-031-0000 17-34-318-012-0000 17-34-318-012-0000 20-03-422-022-0000 20-16-200-036-0000 20-09-201-023-0000 20-09-201-023-0000 20-09-401-004-0000 20-09-401-004-0000 20-09-211-049-0000 20-10-301-046-0000 20-10-301-046-0000 20-03-316-016-0000 17-34-318-014-0000 20-03-316-016-0000 20-03-310-0109-0000 20-10-111-029-0000 20-10-111-029-0000 20-10-111-029-0000 20-10-112-0000 20-10-112-0000 20-10-112-0000 20-10-112-0000 20-10-112-0000 20-10-112-0000 20-10-112-0000 20-10-112-0000 20-10-112-0000 20-10-112-00000 20-10-112-00000 20-10-112-00000 20-10-112-00000 20-10-112-000000 20-10-112-000000 20-10-112-00000000 20-10-112-0000000000 | 3729 S GILES AVE 4640 S VINCENNES AVE 4640 S VINCENNES AVE 4640 S VINCENNES AVE 5560 S SHIELDS AVE 5135 S CALUMET AVE 4317 S CALUMET AVE 4317 S CALUMET AVE 3928 S INDIANA AVE 319 W 515T PL 4953 S PRINCETON AVE 4950 S PRINCETON AVE 4500 S CALUMET AVE 4502 S CALUMET AVE 4502 S CALUMET AVE 4502 S CALUMET AVE 4502 S CALUMET AVE 4513 S MICHIGAN AVE 5341 S PRAIRIE AVE 4314 S VERNON AVE 5341 S PRAIRIE AVE 4314 S VERNON AVE 5609 S LAFAYETTE AVE 631 E 45TH ST 4837 S CALUMET AVE 4413 S WABASH AVE 4413 S WABASH AVE 4413 S WABASH AVE 5021 S PRAIRIE AVE 5255 S UNION AVE 5021 S PRAIRIE AVE 5255 S UNION AVE 5021 S CALUMET AVE 5019 S CALUMET AVE | Owned by City | RM-5 RM-5 RM-5 RS-3 RS-3 RM-5 RM-5 RM-5 RM-5 RM-5 RM-5 RM-5 RM-5 | 3 DOUGLAS 3 GRAND BOULEVARD 3 DOUGLAS 3 ENGLEWOOD 3 WASHINGTON PARK 3 FULLER PARK 3 GRAND BOULEVARD 3 GRAND BOULEVARD 3 FULLER PARK 3 GRAND BOULEVARD 3 WASHINGTON PARK 3 GRAND BOULEVARD 3 WASHINGTON PARK 3 GRAND BOULEVARD 3 WASHINGTON PARK 3 GRAND BOULEVARD 3 RAND BOULEVARD | Partially Verified - | - |
| 20-9-212-031-0000 17-34-318-012-0000 17-34-318-012-0000 20-03-422-022-0000 17-34-322-042-0000 20-16-200-036-0000 20-09-201-023-0000 20-09-201-023-0000 20-09-212-032-0000 20-09-212-032-0000 20-09-211-049-0000 20-10-301-046-0000 20-10-301-046-0000 20-03-316-016-0000 17-34-318-014-0000 20-03-316-016-0000 20-03-3109-003-0000 20-10-011-029-0000 20-10-111-029-0000 20-10-111-029-0000 20-10-111-029-0000 20-10-112-0000 20-03-3109-010-0000 20-03-3109-010-012-0000 20-03-3109-010-012-0000 20-03-3109-010-010-0000 20-03-3109-010-010-0000 20-03-3109-010-0000 20-03-3109-010-0000 20-03-3109-010-0000 20-03-3109-010-0000 20-03-3109-010-0000 20-03-3109-010-0000 20-03-3109-010-0000 20-03-3109-0000 20-03-3109-00000 20-03-3108-010-0000 20-03-3108-010-0000 20-03-3108-010-0000 20-03-3108-010-0000 20-03-3108-010-0000 20-03-3108-010-0000 20-03-3108-010-0000 20-03-3108-010-0000 | 3729 S GILES AVE 4640 S VINCENNES AVE 4640 S VINCENNES AVE 4640 S VINCENNES AVE 5560 S SHIELDS AVE 5135 S CALUMET AVE 4742 S PRINCETON AVE 4317 S CALUMET AVE 319 W 51ST PL 4953 S PRINCETON AVE 4950 S PRINCETON AVE 4950 S PRINCETON AVE 4950 S PRINCETON AVE 4501 S A MICHIGAN AVE 4502 S CALUMET AVE 4502 S CALUMET AVE 4502 S CALUMET AVE 4503 S PRINCETON AVE 4503 S FORLETON AVE 5188 S MICHIGAN AVE 5341 S PRAIRIE AVE 4314 S VERNON AVE 5609 S LAFAVETTE AVE 6331 E 45TH ST 4837 S CALUMET AVE 4739 S PRAIRIE AVE 4739 S PRAIRIE AVE 4739 S PRAIRIE AVE 4739 S PRAIRIE AVE 5609 S INDIANA AVE 5001 S PRAIRIE AVE 5255 S UNION AVE 5215 S CALUMET AVE 4558 S CHAMPLAIN AVE 4558 S CHAMPLAIN AVE 5616 S LA SALLE ST 5633 S PRERY AVE | Owned by City | RM-5 RM-5 RM-5 RM-5 RM-5 RM-5 RM-5 RM-5 | 3 DOUGLAS 3 GRAND BOULEVARD 3 DOUGLAS 3 ENGLEWOOD 3 WASHINGTON PARK 3 FULLER PARK 3 GRAND BOULEVARD 3 GRAND BOULEVARD 3 FULLER PARK 3 GRAND BOULEVARD 3 WASHINGTON PARK 3 GRAND BOULEVARD 3 WASHINGTON PARK 3 GRAND BOULEVARD 3 WASHINGTON PARK 3 GRAND BOULEVARD 4 GRAND BOULEVARD 5 GRAND BOULEVARD 5 GRAND BOULEVARD 6 GRAND BOULEVARD 7 GRAND BOULEVARD 7 GRAND BOULEVARD 8 GRAND BOULEVARD 9 GRAND BOULEVARD 1 GRAND BOULEVARD 2 GRAND BOULEVARD 3 GRAND BOULEVARD 3 GRAND BOULEVARD 3 GRAND BOULEVARD 4 GRAND BOULEVARD 4 GRAND BOULEVARD 5 GRAND BOULEVARD 5 GRAND BOULEVARD 6 GRAND BOULEVARD 7 GRAND BOULEVARD | Partially Verified - | - |
| 20-09-212-031-0000 17-34-318-012-0000 17-34-318-012-0000 20-16-200-036-0000 20-16-200-036-0000 20-09-201-023-0000 20-09-201-023-0000 20-09-212-032-0000 20-09-212-032-0000 20-09-211-049-0000 20-09-211-049-0000 20-09-211-049-0000 20-10-310-0000 20-10-310-0000 20-10-310-0000 20-10-312-013-0000 20-10-312-013-0000 20-10-312-013-0000 20-10-312-013-0000 20-10-312-013-0000 20-10-312-013-0000 20-10-112-020-0000 20-10-110-029-0000 20-10-110-029-0000 20-10-110-029-0000 20-10-112-0000 20-10-112-0000 20-10-112-0000 20-10-112-0000 20-10-112-0000 20-10-112-0000 20-10-112-0000 20-10-112-0000 20-10-112-0000 20-10-112-0000 20-10-112-0000 20-10-112-0000 20-10-112-0000 20-10-112-0000 20-10-112-0000 20-10-112-00000 20-10-112-00000 20-10-102-0000 20-10-102-0000 20-10-102-0000 20-10-102-0000 20-10-102-0000 20-10-102-0000 20-10-102-0000 20-10-102-0000 20-10-102-0000 20-10-102-0000 20-10-10000 | 3729 S GILES AVE 4640 S VINCENNES AVE 4640 S VINCENNES AVE 4640 S VINCENNES AVE 5560 S SHIELDS AVE 5135 S CALUMET AVE 4742 S PRINCETON AVE 4317 S CALUMET AVE 3928 S INDIANA AVE 319 W 515T PL 4953 S PRINCETON AVE 4950 S PRINCETON AVE 4950 S PRINCETON AVE 4950 S PRINCETON AVE 4502 S CALUMET AVE 4502 S CALUMET AVE 4502 S CALUMET AVE 4503 S CALUMET AVE 4503 S CALUMET AVE 6314 S VERNON AVE 5641 S PRAIRIE AVE 4314 S VERNON AVE 5641 S THE AVE 4413 S WABASH AVE 4423 S VABASH AVE 4425 S PRAIRIE AVE 4431 S VABASH AVE 5926 S INDIANA AVE 5021 S PRAIRIE AVE 5255 S UNION AVE 5221 S UNION AVE 5221 S UNION AVE 5233 S CALUMET AVE 4558 S CHAMPLAIN AVE 5616 S LA SALLE ST 5633 S PERRY AVE 5231 S CALUMET AVE | Owned by City | RM-5 RM-5 RM-5 RM-5 RM-5 RM-5 RM-5 RM-5 | 3 DOUGLAS 3 GRAND BOULEVARD 3 DOUGLAS 3 ENGLEWOOD 3 WASHINGTON PARK 3 FULLER PARK 3 GRAND BOULEVARD 3 FULLER PARK 4 FULLER PARK 5 FULLER PARK 6 FULLER PARK 7 FULLER PARK 8 WASHINGTON PARK 9 GRAND BOULEVARD 9 WASHINGTON PARK 9 GRAND BOULEVARD 10 WASHINGTON PARK 10 GRAND BOULEVARD 10 GRAND BOULEVARD 11 GRAND BOULEVARD 12 GRAND BOULEVARD 13 GRAND BOULEVARD 14 GRAND BOULEVARD 15 GRAND BOULEVARD 16 GRAND BOULEVARD 17 GRAND BOULEVARD 18 GRAND BOULEVARD 18 GRAND BOULEVARD 19 GRAND BOULEVARD 19 GRAND BOULEVARD 19 GRAND BOULEVARD 20 GRAND BOULEVARD 3 GRAND BOULEVARD 4 GRAND BOULEVARD 5 GRAND BOULEVARD 5 GRAND BOULEVARD 6 GRAND BOULEVARD 7 GRAND BOULEVARD | Partially Verified - Unverified - Partially Verified - | - |
| 20-09-212-031-0000 17-34-318-012-0000 17-34-318-012-0000 20-03-422-022-0000 17-34-322-042-0000 20-16-200-036-0000 20-09-201-023-0000 20-09-201-023-0000 20-09-401-004-0000 20-09-401-004-0000 20-09-211-049-0000 20-10-301-046-0000 17-34-318-014-0000 17-34-318-014-0000 20-03-316-016-0000 17-34-318-014-0000 20-03-310-003-0000 20-03-109-003-0000 20-03-109-003-0000 20-03-109-003-0000 20-03-109-003-0000 20-03-109-003-0000 20-03-109-003-0000 20-03-109-003-0000 20-03-109-003-0000 20-03-109-0000 20-03-109-0000 20-03-109-0000 20-03-109-0000 20-03-109-0000 20-03-109-0000 20-03-109-0000 20-03-109-0000 20-03-109-0000 20-03-109-0000 20-03-109-00000 20-03-109-00000 20-03-109-00000 20-03-109-00000 20-03-109-00000 20-03-109-00000 20-03-109-00000 20-03-109-00000 20-03-109-00000 20-03-109-00000 20-03-109-00000 20-03-109-00000 20-03-109-00000 20-03-109-00000 20-03-109-00000 20-03-109-00000 20-03-109-00000 20-03-11-005-00000 20-03-10-005-00000 20-03-10-005-00000 20-03-10-005-00000 20-03-10-005-00000 | 3729 S GILES AVE 4640 S VINCENNES AVE 4640 S VINCENNES AVE 4640 S VINCENNES AVE 5560 S SHIELDS AVE 5135 S CALUMET AVE 4317 S CALUMET AVE 4317 S CALUMET AVE 3928 S INDIANA AVE 319 W 515T PL 4953 S PRINCETON AVE 4950 S PRINCETON AVE 4500 S CALUMET AVE 4502 S CALUMET AVE 4502 S CALUMET AVE 4502 S CALUMET AVE 4502 S CALUMET AVE 4503 S GILES AVE 4015 S INDIANA AVE 5341 S PRAIRIE AVE 4314 S VERNON AVE 5609 S LAFAYETTE AVE 631 E 45TH ST 4837 S CALUMET AVE 4413 S WABASH AVE 4413 S WABASH AVE 4612 S WABASH AVE 5021 S PRAIRIE AVE 5021 S PRAIRIE AVE 5021 S PRAIRIE AVE 5021 S CALUMET AVE 5025 S UNION AVE 5021 S CALUMET AVE 5038 S CRAMPLAIN AVE 5041 S PRAIRIE AVE 5058 S CHAMPLAIN AVE 5061 S LA SALLE ST 5633 S PERRY AVE 5041 S CALUMET AVE 5043 S PERRY AVE 5041 S CALUMET AVE 5043 S PERRY AVE 5041 S CALUMET AVE | Owned by City | RM-5 RM-5 RM-5 RM-5 RM-5 RM-5 RM-5 RM-5 | 3 DOUGLAS 3 GRAND BOULEVARD 3 DOUGLAS 3 ENGLEWOOD 3 WASHINGTON PARK 3 FULLER PARK 3 GRAND BOULEVARD 3 GRAND BOULEVARD 3 FULLER PARK 3 GRAND BOULEVARD 3 WASHINGTON PARK 4 GRAND BOULEVARD 5 WASHINGTON PARK 5 GRAND BOULEVARD 6 GRAND BOULEVARD 7 GRAND BOULEVARD 8 GRAND BOULEVARD 9 GRAND BOULEVARD 9 GRAND BOULEVARD 10 GRAND BOULEVARD 11 GRAND BOULEVARD 12 GRAND BOULEVARD 13 GRAND BOULEVARD 14 GRAND BOULEVARD 15 GRAND BOULEVARD 16 GRAND BOULEVARD 17 GRAND BOULEVARD 18 GRAND BOULEVARD 19 GRAND BOULEVARD 19 GRAND BOULEVARD 20 GRAND BOULEVARD 3 GRAND BOULEVARD 4 GRAND BOULEVARD 5 GRAND BOULEVARD 5 GRAND BOULEVARD 6 GRAND BOULEVARD 7 SEMENTIFY OF THE PARK 7 SEMENTIFY | Partially Verified - | - |
| 20-09-212-031-0000 17-34-318-012-0000 17-34-318-012-0000 20-03-422-022-0000 17-34-322-042-0000 20-16-200-036-0000 20-09-201-023-0000 20-09-201-023-0000 20-09-212-032-0000 20-09-212-032-0000 20-09-211-049-0000 20-10-301-046-0000 20-10-301-046-0000 20-03-3109-003-0000 20-10-301-0040-0000 20-10-301-040-0000 20-10-301-0000 20-10-301-0000 20-10-301-0000 20-10-301-0000 20-10-301-0000 20-10-301-0000 20-10-301-0000 20-10-301-0000 20-301-0000 20-301-0000 20-301-0000 20-301-0000 20-301-0000 20-301-0000 20-301-0000 20-301-0000 20-301-0000 20-301-0000 20-301-0000 20-301-0000 20-301-0000 20-301-0000 20-301-0000 20-301-0000 20-301-0000 20-301-0000 20-301-0000 20-301-0000 20-301-0000 20-301-0000 20-301-0000 | 3729 S GILES AVE 4640 S VINCENNES AVE 4640 S VINCENNES AVE 4640 S VINCENNES AVE 5560 S SHIELDS AVE 5560 S SHIELDS AVE 5135 S CALUMET AVE 4742 S PRINCETON AVE 4317 S CALUMET AVE 3928 S INDIANA AVE 319 W 51ST PL 4953 S PRINCETON AVE 4950 S PRINCETON AVE 4950 S PRINCETON AVE 4950 S PRINCETON AVE 4502 S CALUMET AVE 4502 S CALUMET AVE 4503 S CALUMET AVE 4503 S CALUMET AVE 4314 S VERNON AVE 5341 S PRAIRIE AVE 4314 S VERNON AVE 5609 S LAFAVETTE AVE 631 E 45TH ST 4837 S CALUMET AVE 4739 S PRAIRIE AVE 4413 S WABASH AVE 3926 S INDIANA AVE 5021 S PRAIRIE AVE 5255 S UNION AVE 5212 S UNION AVE 5215 S UNION AVE 5261 S LASALLEST 5633 S PERRY AVE 5219 S CALUMET AVE 4558 S CHAMPLAIN AVE 5616 S LA SALLEST 5633 S PERRY AVE 5219 S CALUMET AVE | Owned by City | RM-5 RM-5 RM-5 RM-5 RS-3 RM-5 RS-3 RM-5 RS-3 RS-3 RS-3 RS-3 RM-5 RM-5 RM-5 RM-5 RM-5 RM-5 RM-5 RM-5 | 3 DOUGLAS 3 GRAND BOULEVARD 3 DOUGLAS 3 ENGLEWOOD 3 WASHINGTON PARK 3 GRAND BOULEVARD 3 FULLER PARK 3 GRAND BOULEVARD 3 FULLER PARK 3 GRAND BOULEVARD 3 GRAND BOULEVARD 4 GRAND BOULEVARD 5 GRAND BOULEVARD 5 GRAND BOULEVARD 6 GRAND BOULEVARD 7 GRAND BOULEVARD | Partially Verified - | - |
| 20-09-212-031-0000 17-34-318-012-0000 20-03-422-022-0000 17-34-318-012-0000 20-16-200-036-0000 20-16-200-036-0000 20-09-201-023-0000 20-09-201-023-0000 20-09-212-032-0000 20-09-212-032-0000 20-09-211-049-0000 20-09-211-049-0000 20-10-310-010-0000 20-10-316-016-0000 20-03-316-016-0000 20-03-316-016-0000 20-10-312-013-0000 20-10-312-013-0000 20-10-312-013-0000 20-10-312-013-0000 20-10-112-020-0000 20-10-110-020-0000 20-10-110-020-0000 20-10-110-020-0000 20-10-110-020-0000 20-10-112-0000 20-10-112-0000 20-10-112-0000 20-10-112-0000 20-10-112-0000 20-10-112-0000 20-10-112-0000 20-10-112-0000 20-10-112-0000 20-10-104-0000 20-10-104-00000 20-10-104-0000 20-10-104-0000 20-10-104-0000 20-10-104-0000 20-10-104-0000 20-10-104-0000 20-10-104-0000 20-10-105-0000 20-10-105-0000 20-10-105-0000 20-10-105-0000 20-10-30-0000 20-10-30-00000 20-10-30-00000 20-03-311-004-0000 20-03-310-0000000 20-03-310-000000000 | 3729 S GILES AVE 4640 S VINCENNES AVE 4640 S VINCENNES AVE 4640 S VINCENNES AVE 5560 S SHIELDS AVE 5135 S CALUMET AVE 4742 S PRINCETON AVE 4317 S CALUMET AVE 3928 S INDIANA AVE 319 W 515T PL 4953 S PRINCETON AVE 4950 S PRINCETON AVE 4950 S PRINCETON AVE 4502 S CALUMET AVE 4502 S CALUMET AVE 4502 S CALUMET AVE 4502 S CALUMET AVE 4503 S INDIANA AVE 5131 S PRAIRIE AVE 4314 S VERNON AVE 5609 S LAFAVETTE AVE 631 E 45TH ST 4373 S CALUMET AVE 4739 S PRAIRIE AVE 5021 S PRAIRIE AVE 5021 S PRAIRIE AVE 5021 S PRAIRIE AVE 5021 S PRAIRIE AVE 5031 S CALUMET AVE 5032 S CALUMET AVE 5033 S GIRDIANA AVE 5034 S VABASH AVE 5035 S CHAMPLAIN AVE 5035 S CHAMPLAIN AVE 5616 S LA SALLE ST 5633 S PERRY AVE 5239 S CALUMET AVE 4407 S CALUMET AVE | Owned by City | RM-5 RM-5 RM-5 RM-5 RM-5 RM-5 RM-5 RM-5 | 3 DOUGLAS 3 GRAND BOULEVARD 3 DOUGLAS 3 ENGLEWOOD 3 WASHINGTON PARK 3 GRAND BOULEVARD 3 GRAND BOULEVARD 3 GRAND BOULEVARD 3 FULLER PARK 4 WASHINGTON PARK 5 GRAND BOULEVARD 6 WASHINGTON PARK 7 GRAND BOULEVARD 7 GRAND BOULEVARD 8 GRAND BOULEVARD 9 GRAND BOULEVARD 9 GRAND BOULEVARD 10 GRAND BOULEVARD 11 GRAND BOULEVARD 12 GRAND BOULEVARD 13 GRAND BOULEVARD 14 GRAND BOULEVARD 15 GRAND BOULEVARD 16 GRAND BOULEVARD 17 GRAND BOULEVARD 18 GRAND BOULEVARD 18 GRAND BOULEVARD 18 GRAND BOULEVARD 18 GRAND BOULEVARD 28 GRAND BOULEVARD 29 GRAND BOULEVARD 20 GRAND BOULEVARD 20 GRAND BOULEVARD 21 GRAND BOULEVARD 22 GRAND BOULEVARD 23 GRAND BOULEVARD 24 GRAND BOULEVARD 25 GRAND BOULEVARD 26 GRAND BOULEVARD 27 GRAND BOULEVARD 28 GRAND BOULEVARD 38 GRAND BOULEVARD | Partially Verified - Unverified - Partially Verified - | - |
| 20-99-212-031-0000 17-34-318-012-0000 17-34-318-012-0000 20-03-422-022-0000 20-16-200-036-0000 20-09-201-023-0000 20-09-201-023-0000 20-09-401-004-0000 20-09-401-004-0000 20-09-211-049-0000 20-09-211-049-0000 20-09-211-049-0000 20-09-211-049-0000 20-09-211-049-0000 20-09-211-049-0000 20-09-211-049-0000 20-09-211-049-0000 20-09-211-049-0000 20-09-211-049-0000 20-09-211-049-0000 20-09-211-049-0000 20-09-211-049-0000 20-09-211-049-0000 20-09-210-0000 20-09-210-0000 20-09-210-0000 20-09-310-021-0000 20-09-310-021-0000 20-09-310-021-0000 20-09-310-021-0000 20-09-310-021-0000 20-09-310-021-0000 20-09-310-021-0000 20-09-310-021-0000 20-01-123-007-0000 20-01-123-007-0000 20-01-01-206-025-0000 20-01-01-0000 20-01-01-0000 20-01-01-00000 20-01-01-00000 20-01-01-00000 20-01-01-00000 20-01-01-00000 20-01-01-00000 20-01-01-00000 20-01-01-00000 20-01-01-00000 | 3729 S GILES AVE 4640 S VINCENNES AVE 4640 S VINCENNES AVE 4640 S VINCENNES AVE 5560 S SHIELDS AVE 5135 S CALUMET AVE 4742 S PRINCETON AVE 4317 S CALUMET AVE 319 V 515T PL 4953 S PRINCETON AVE 4950 S PRINCETON AVE 4950 S PRINCETON AVE 4500 S CALUMET AVE 3733 S GILES AVE 4502 S CALUMET AVE 3733 S GILES AVE 4501 S FINDIANA AVE 5341 S PRAIRIE AVE 4314 S VERNON AVE 5609 S LAFAYETTE AVE 631 E 45TH ST 4837 S CALUMET AVE 4739 S PRAIRIE AVE 4413 S WABASH AVE 4612 S WABASH AVE 5021 S FRAIRIE AVE 5255 S UNION AVE 5021 S PRAIRIE AVE 5255 S UNION AVE 5021 S FRAIRIE AVE 5255 S UNION AVE 5021 S CALUMET AVE 5031 S FRAIRIE AVE 5255 S UNION AVE 5021 S CALUMET AVE 5031 S FRAIRIE AVE 5255 S UNION AVE 5021 S CALUMET AVE 5031 S CALUMET AVE 5255 S CHAMPLAIN AVE 5616 S LA SALLE ST 5633 S PERRY AVE 5219 S CALUMET AVE 4407 S CALUMET AVE 4407 S CALUMET AVE 4407 S CALUMET AVE 4407 S CALUMET AVE | Owned by City | RM-5 RM-5 RM-5 RM-5 RM-5 RM-5 RM-5 RM-5 | 3 DOUGLAS 3 GRAND BOULEVARD 3 DOUGLAS 3 ENGLEWOOD 3 WASHINGTON PARK 3 FULLER PARK 3 GRAND BOULEVARD 3 GRAND BOULEVARD 3 FULLER PARK 3 GRAND BOULEVARD 3 WASHINGTON PARK 4 GRAND BOULEVARD 5 WASHINGTON PARK 5 GRAND BOULEVARD 6 GRAND BOULEVARD 7 GRAND BOULEVARD 8 GRAND BOULEVARD 9 GRAND BOULEVARD 9 GRAND BOULEVARD 10 GRAND BOULEVARD 11 GRAND BOULEVARD 12 GRAND BOULEVARD 13 GRAND BOULEVARD 14 GRAND BOULEVARD 15 GRAND BOULEVARD 16 GRAND BOULEVARD 17 GRAND BOULEVARD 18 GRAND BOULEVARD 19 GRAND BOULEVARD 20 GRAND BOULEVARD 3 GRAND BOULEVARD 4 GRAND BOULEVARD 5 GRAND BOULEVARD 5 GRAND BOULEVARD 6 GRAND BOULEVARD 7 SEWEITY 7 GRAND BOULEVARD 7 SEWEITY 7 GRAND BOULEVARD 7 SEWEITY 7 GRAND BOULEVARD | Partially Verified - | - |
| 20-09-212-031-0000 17:34-318-012-0000 17:34-318-012-0000 20-03-422-022-0000 17:34-322-042-0000 20-16-200-036-0000 20-09-201-023-0000 20-09-201-023-0000 20-09-212-032-0000 20-09-212-032-0000 20-09-211-049-0000 20-10-301-046-0000 20-10-301-046-0000 20-03-3109-0010 20-03-3109-0010 20-03-3109-0010 20-03-3109-0010 20-03-3109-0010 20-03-3109-0010 20-03-3109-0010 20-03-3109-0010 20-03-3109-0010 20-03-3109-0010 20-03-3109-0010 20-03-3109-0010 20-03-3109-0010 20-03-3109-0010 20-03-3109-0010 20-03-3109-0010 20-03-3109-0010 20-03-3109-0010 20-03-3109-0010 20-03-3109-0010 20-03-3109-0010 20-03-3109-0010 20-03-3109-0010 20-03-3109-0010 20-03-3109-0010 20-03-3109-0010 20-03-3109-0010 20-03-3109-0010 20-03-3109-0010 20-03-311-004-0000 20-03-3109-016-0000 20-03-3109-016-0000 20-03-3109-016-0000 20-03-3109-016-0000 20-03-3109-016-0000 | 3729 S GILES AVE 4640 S VINCENNES AVE 4640 S VINCENNES AVE 4640 S VINCENNES AVE 5560 S SHIELDS AVE 5135 S CALUMET AVE 4742 S PRINCETON AVE 4317 S CALUMET AVE 3928 S INDIANA AVE 319 W 51ST PL 4953 S PRINCETON AVE 4950 S PRINCETON AVE 4950 S PRINCETON AVE 4502 S CALUMET AVE 4502 S CALUMET AVE 4502 S CALUMET AVE 4503 S CALUMET AVE 4503 S CALUMET AVE 4503 S CALUMET AVE 4314 S VERNON AVE 5341 S PRAIRIE AVE 4314 S VERNON AVE 5609 S LAFAVETTE AVE 631 E 45TH ST 4837 S CALUMET AVE 4739 S PRAIRIE AVE 4739 S PRAIRIE AVE 4739 S PRAIRIE AVE 4739 S PRAIRIE AVE 5255 S UNION AVE 5221 S UNION AVE 5221 S UNION AVE 5231 S UNION AVE 5232 S UNION AVE 5233 S PERRY AVE 5253 S PERRY AVE 5253 S PRAIRIE AVE 4407 S CALUMET AVE | Owned by City | RM-5 RM-5 RM-5 RS-3 RM-5 RS-3 RM-5 RS-3 RS-3 RS-3 RS-3 RS-3 RM-5 RM-5 RM-5 RM-5 RM-5 RM-5 RM-5 RM-5 | 3 DOUGLAS 3 GRAND BOULEVARD 3 DOUGLAS 3 ENGLEWOOD 3 WASHINGTON PARK 3 GRAND BOULEVARD 3 GRAND BOULEVARD 3 GRAND BOULEVARD 3 FULLER PARK 3 GRAND BOULEVARD 3 GRAND BOULEVARD 4 GRAND BOULEVARD 5 GRAND BOULEVARD 5 GRAND BOULEVARD 6 GRAND BOULEVARD 7 GRAND BOULEVARD 7 GRAND BOULEVARD 8 GRAND BOULEVARD 9 GRAND BOULEVARD 9 GRAND BOULEVARD 1 GRAND BOULEVARD 1 GRAND BOULEVARD 1 GRAND BOULEVARD 2 GRAND BOULEVARD 3 GRAND BOULEVARD 4 GRAND BOULEVARD 5 GRAND BOULEVARD 6 GRAND BOULEVARD 7 GRAND BOULEVARD 7 GRAND BOULEVARD 8 GRAND BOULEVARD 9 GRAND BOULEVARD | Partially Verified - | - |
| 20-9-212-031-0000 17-34-318-012-0000 17-34-318-012-0000 20-16-200-036-0000 20-16-200-036-0000 20-19-201-023-0000 20-03-305-003-0000 20-03-305-003-0000 20-03-305-003-0000 20-09-212-032-0000 20-09-211-049-0000 20-09-211-049-0000 20-10-301-046-0000 20-03-316-016-0000 20-03-316-016-0000 20-03-316-010-0000 20-10-312-013-0000 20-10-312-013-0000 20-10-312-013-0000 20-10-312-013-0000 20-10-110-029-0000 20-10-110-029-0000 20-10-110-029-0000 20-10-110-029-0000 20-10-110-029-0000 20-10-128-007-0000 20-10-128-007-0000 20-10-128-007-0000 20-10-128-007-0000 20-10-129-0000 20-10-123-007-0000 20-10-123-007-0000 20-10-131-009-0000 20-10-131-009-0000 20-10-131-009-0000 20-10-131-009-0000 20-10-130-009-310-0000 20-10-130-009-310-0000 20-10-130-009-310-0000 20-10-10-0000 20-10-10-0000 20-10-10-0000 20-10-10-0000 20-10-10-0000 20-10-10-0000 20-03-311-004-0000 20-03-311-004-0000 20-03-421-024-0000 20-03-421-024-0000 20-03-121-038-0000 | 3729 S GILES AVE 4640 S VINCENNES AVE 4640 S VINCENNES AVE 4640 S VINCENNES AVE 5560 S SHIELDS AVE 5135 S CALUMET AVE 4742 S PRINCETON AVE 4317 S CALUMET AVE 3928 S INDIANA AVE 319 W 515T PL 4953 S PRINCETON AVE 4950 S PRINCETON AVE 4503 S PRINCETON AVE 4503 S PRINCETON AVE 4503 S CALUMET AVE 4503 S CALUMET AVE 4503 S CALUMET AVE 4503 S CALUMET AVE 4504 S CALUMET AVE 43733 S GILES AVE 4015 S INDIANA AVE 5641 S PRAIRIE AVE 4314 S VERNOM AVE 5649 S LAFAYETTE AVE 631 E 45TH ST 4373 S CALUMET AVE 4739 S PRAIRIE AVE 5615 S UNION AVE 5021 S PRAIRIE AVE 5021 S PRAIRIE AVE 5031 S PRAIRIE AVE 5032 S CALUMET AVE 5033 S PRAIRIE AVE 5045 S CALUMET AVE 5045 S CALUMET AVE 5040 S CALUMET AVE 5053 S D S CALUMET AVE 4407 S CALUMET AVE 4400 S VINCENNES AVE 4839 S PRARIRIE AVE | Owned by City | RM-5 RM-5 RM-5 RM-5 RM-5 RM-5 RM-5 RM-5 | 3 DOUGLAS 3 GRAND BOULEVARD 3 DOUGLAS 3 ENGLEWOOD 3 WASHINGTON PARK 3 FULLER PARK 3 GRAND BOULEVARD 3 GRAND BOULEVARD 4 FULLER PARK 5 FULLER PARK 5 FULLER PARK 6 FULLER PARK 6 FULLER PARK 7 FULLER PARK 7 FULLER PARK 8 WASHINGTON PARK 9 GRAND BOULEVARD 9 WASHINGTON PARK 9 GRAND BOULEVARD 10 WASHINGTON PARK 10 GRAND BOULEVARD 11 GRAND BOULEVARD 12 GRAND BOULEVARD 13 GRAND BOULEVARD 14 GRAND BOULEVARD 15 GRAND BOULEVARD 16 GRAND BOULEVARD 17 GRAND BOULEVARD 17 GRAND BOULEVARD 18 GRAND BOULEVARD 19 GRAND BOULEVARD 19 GRAND BOULEVARD 19 GRAND BOULEVARD 20 GRAND BOULEVARD 3 GRAND BOULEVARD 3 GRAND BOULEVARD 4 GRAND BOULEVARD 5 GRAND BOULEVARD 5 GRAND BOULEVARD 6 GRAND BOULEVARD 7 GRAND BOULEVARD | Partially Verified - | - |
| 20-09-212-031-0000 17:34-318-012-0000 17:34-318-012-0000 20-03-422-022-0000 17:34-322-042-0000 20-16-200-036-0000 20-09-201-023-0000 20-09-201-023-0000 20-09-212-032-0000 20-09-212-032-0000 20-09-211-049-0000 20-10-301-046-0000 20-10-301-046-0000 20-03-3109-0010 20-03-3109-0010 20-03-3109-0010 20-03-3109-0010 20-03-3109-0010 20-03-3109-0010 20-03-3109-0010 20-03-3109-0010 20-03-3109-0010 20-03-3109-0010 20-03-3109-0010 20-03-3109-0010 20-03-3109-0010 20-03-3109-0010 20-03-3109-0010 20-03-3109-0010 20-03-3109-0010 20-03-3109-0010 20-03-3109-0010 20-03-3109-0010 20-03-3109-0010 20-03-3109-0010 20-03-3109-0010 20-03-3109-0010 20-03-3109-0010 20-03-3109-0010 20-03-3109-0010 20-03-3109-0010 20-03-3109-0010 20-03-311-004-0000 20-03-3109-016-0000 20-03-3109-016-0000 20-03-3109-016-0000 20-03-3109-016-0000 20-03-3109-016-0000 | 3729 S GILES AVE 4640 S VINCENNES AVE 4640 S VINCENNES AVE 4640 S VINCENNES AVE 5560 S SHIELDS AVE 5135 S CALUMET AVE 4742 S PRINCETON AVE 4317 S CALUMET AVE 3928 S INDIANA AVE 319 W 51ST PL 4953 S PRINCETON AVE 4950 S PRINCETON AVE 4950 S PRINCETON AVE 4502 S CALUMET AVE 4502 S CALUMET AVE 4502 S CALUMET AVE 4503 S CALUMET AVE 4503 S CALUMET AVE 4503 S CALUMET AVE 4314 S VERNON AVE 5341 S PRAIRIE AVE 4314 S VERNON AVE 5609 S LAFAVETTE AVE 631 E 45TH ST 4837 S CALUMET AVE 4739 S PRAIRIE AVE 4739 S PRAIRIE AVE 4739 S PRAIRIE AVE 4739 S PRAIRIE AVE 5255 S UNION AVE 5221 S UNION AVE 5221 S UNION AVE 5231 S UNION AVE 5232 S UNION AVE 5233 S PERRY AVE 5253 S PERRY AVE 5253 S PRAIRIE AVE 4407 S CALUMET AVE | Owned by City | RM-5 RM-5 RM-5 RS-3 RM-5 RS-3 RM-5 RS-3 RS-3 RS-3 RS-3 RS-3 RM-5 RM-5 RM-5 RM-5 RM-5 RM-5 RM-5 RM-5 | 3 DOUGLAS 3 GRAND BOULEVARD 3 DOUGLAS 3 ENGLEWOOD 3 WASHINGTON PARK 3 GRAND BOULEVARD 3 GRAND BOULEVARD 3 GRAND BOULEVARD 3 FULLER PARK 3 WASHINGTON PARK 3 GRAND BOULEVARD 3 GRAND BOULEVARD 3 WASHINGTON PARK 4 GRAND BOULEVARD 5 GRAND BOULEVARD 5 GRAND BOULEVARD 6 GRAND BOULEVARD 7 GRAND BOULEVARD 7 GRAND BOULEVARD 8 GRAND BOULEVARD 9 GRAND BOULEVARD 9 GRAND BOULEVARD 1 GRAND BOULEVARD 1 GRAND BOULEVARD 1 GRAND BOULEVARD 2 GRAND BOULEVARD 3 GRAND BOULEVARD 4 GRAND BOULEVARD 5 GRAND BOULEVARD 6 GRAND BOULEVARD 7 GRAND BOULEVARD 7 GRAND BOULEVARD 8 GRAND BOULEVARD 9 GRAND BOULEVARD 9 GRAND BOULEVARD 9 GRAND BOULEVARD 1 GRAND BOULEVARD | Partially Verified - | - |

| 20-16-204-044-0000 20-04-414-008-0000 20-10-310-039-0000 | | | | | | | |
|------------------------------------------------------------------------------------------------------------------------------------------------------------------------------------------------------------------------------------------------------------------------------------------------------------------------------------------------------------------------------------------------------------------------------------------------------------------------------------------------------------------------------------------------------------------------------------------------------------------------------------------------------------------------------------------------------------------------------------------------------------------------------------------------------------------------------------------------------------------------------------------------------------------------------------------------------------------------------------------------------------------------------------------------------------------------------------------------------------------------|-------------------------------------------------------------------------------------------------------------------------------------------------------------------------------------------------------------------------------------------------------------------------------------------------------------------------------------------------------------------------------------------------------------------------------------------------------------------------------------------------------------------------------------------------------------------------------------------------------------------------------------------------------------------------------------------------------------------------------------------------------------------------------------------------------------------------------------------------------------------------------------------------------------------------------------------------------------------------------------------------------------------------------------------------------------------------------------------------------------------------------------------------------------------------------------------------------------------------------------------------------------------------------------------------|---------------------------------------------------------------------------------------------------------------------------------------------------------------------------------------------------------------------------------------------------------------------------------------------------------------------------------------------------------------------------------------------------------------------------------------------------------------------------------------------------------------------------------------------------------------------------------------------------------------------------------------------------------------------------------------------------------------------------------------------------------------------------------------------------------------------------------------------------------------------------------------------------------------------------------------------------------------------------------------------------------------------------------------------------------------------------------------------------------------------------------------------------------------------------------------------|-------------------------------------------|-----------------------------------------------------------------------------------------------------------------------------------------------------------------------------------------------------------------------------------------------------|--------------------------------------------------------------------------------------------------------------------------------------------------------------------------------------------------------------------------------------------------------------------------------------------------------------------------------------------------------------------------------------------------------------------------------------------------------------------------------------------------------------------------------------------------------------------------------------------------------------------------------------------------------------------------------------------------------------------------------------------------------------------------------------------------------------------------------------------------------------------------------------------------------------------------------------------------------------------------------------------------------------------------------------------------------------------------------------------------------------------------------------------------------------------------------------------------------------------------------------------------------------------------------------------------------------------------------------------------------------------------------------------------------------------------------------------------------------------------------------------------------------------------------------------------------------------------------------------------------------------------------------------------------------------------------------------------------------------------------------------------------------------------------------------------------------------------------------------------------------------------------------------------------------------------------------------------------------------------------------------------------------------------------------------------------------------------------------------------------------------------------|------------------------------------------------------------------------------------------------------------------------------------------------------------------------------------------------------------------------------------------------------------------------------------------------------------------------------------------------------------------------------------------------------------------------------------------------------------------------------------------------------------------------------------------------------------------------------------------------------------------------------------------------------------------------------------------------------------------------------------------|-----------------------------------------------|
| | 5550 S LA SALLE ST | , , | - | RS-3 | 3 ENGLEWOOD | Unverified | - |
| 20-10-310-033-0000 | 4447 S STEWART AVE 5332 S INDIANA AVE | Owned by City Owned by City | - | RS-3 RM-5 | 3 FULLER PARK 3 WASHINGTON PARK | Partially Verified Partially Verified | - |
| 20-09-310-037-0000 | 5232 S LOWE AVE | | - | RS-3 | 3 NEW CITY | Unverified | |
| 20-09-414-034-0000 | 5408 S SHIELDS AVE | | _ | RS-3 | 3 FULLER PARK | Unverified | - |
| 20-04-415-013-0000 | 4461 S SHIELDS AVE | | - | RS-3 | 3 FULLER PARK | Unverified | - |
| 20-03-322-019-0000 | 4618 S CALUMET AVE | Owned by City | - | RM-5 | 3 GRAND BOULEVARD | Partially Verified | |
| 17-27-108-003-0000 | 2315 S STATE ST | Owned by City | - | DX-3 | 3 NEAR SOUTH SIDE | Partially Verified | |
| 20-03-119-011-0000 | 4247 S WABASH AVE | Owned by City | - | B3-2 | 3 GRAND BOULEVARD | Partially Verified | |
| 20-10-306-035-0000 | 5206 S DR MARTIN LUTHER KING JR DR | Owned by City | - | RM-5 | 3 WASHINGTON PARK | Partially Verified | - |
| 20-10-301-025-0000 | 5221 S WABASH AVE | Owned by City | - | RT-4 | 3 WASHINGTON PARK | Partially Verified | - |
| 20-10-114-009-0000 | 4933 S MICHIGAN AVE | Owned by City | - | RM-5 | 3 GRAND BOULEVARD | Partially Verified | - |
| 20-09-318-011-0000 | 5325 S UNION AVE | Owned by City | - | RS-3 | 3 NEW CITY | Unverified | |
| 20-04-402-018-0000 | 4318 S WELLS ST | | - | RS-3 | 3 FULLER PARK | Partially Verified | |
| 20-10-111-002-0000 | 4809 S CALUMET AVE | Owned by City | - | RM-5 | 3 GRAND BOULEVARD | Partially Verified | |
| 17-34-313-016-0000 | 3724 S WABASH AVE | Owned by City | - | RM-5 | 3 DOUGLAS | Partially Verified | - |
| 20-09-416-030-0000 | 5423 S SHIELDS AVE | Owned by City | - | RS-3 | 3 FULLER PARK | Partially Verified | - |
| 20-09-417-070-0000 | 5434 S WELLS ST | | - | RS-3 | 3 FULLER PARK | Partially Verified | - |
| 20-09-400-020-0000 | 5118 S PRINCETON AVE | Owned by City | - | RS-3 | 3 FULLER PARK | Unverified | - |
| 20-03-303-015-0000 20-09-422-064-0000 | 231 E 43RD ST 5400 S DEARBORN ST | Owned by City Owned by City | - | B3-3 RT-4 | 3 GRAND BOULEVARD 3 WASHINGTON PARK | Partially Verified Partially Verified | - |
| 20-09-310-010-0000 | 5223 S UNION AVE | | - | RS-3 | 3 NEW CITY | Unverified | |
| 20-09-416-065-0000 | 5418 S PRINCETON AVE | Owned by City | _ | RS-3 | 3 FULLER PARK | Unverified | |
| 20-09-319-018-0000 | 5345 S LOWE AVE | Owned by City | _ | RS-3 | 3 NEW CITY | Partially Verified | _ |
| 20-03-207-020-0000 | 3969 S VINCENNES AVE | Owned by City | | RT-4 | 4 GRAND BOULEVARD | Unverified | _ |
| 20-03-405-037-0000 | 714 E 44TH ST | Owned by City | - | RT-4 | 4 GRAND BOULEVARD | Unverified | _ |
| 20-03-405-040-0000 | 724 E 44TH ST | | - | RT-4 | 4 GRAND BOULEVARD | Unverified | |
| 20-03-427-029-0000 | 4638 S EVANS AVE | Owned by City | - | RT-4 | 4 GRAND BOULEVARD | Unverified | |
| 20-03-201-058-0000 | 3907 S VINCENNES AVE | Owned by City | - | B3-3 | 4 GRAND BOULEVARD | Unverified | |
| 20-03-201-063-0000 | 3925 S VINCENNES AVE | Owned by City | - | RM-5 | 4 GRAND BOULEVARD | Unverified | - |
| 20-03-201-065-0000 | 3929 S VINCENNES AVE | Owned by City | - | RM-5 | 4 GRAND BOULEVARD | Unverified | - |
| 20-03-420-007-0000 | 4523 S EVANS AVE | Owned by City | - | RT-4 | 4 GRAND BOULEVARD | Unverified | - |
| 20-03-420-025-0000 | 4516 S COTTAGE GROVE AVE | Owned by City | - | B1-5 | 4 GRAND BOULEVARD | Unverified | |
| 20-03-420-006-0000 | 4521 S EVANS AVE | | - | RT-4 | 4 GRAND BOULEVARD | Verified | 11/10/1997 - |
| 20-03-202-005-0000 | 718 E PERSHING RD | | - | PD 840 | 4 OAKLAND | Partially Verified | |
| 17-35-103-004-0000 | 858 E OAKWOOD BLVD | Owned by City | - | RM-5 | 4 OAKLAND | Partially Verified | - |
| 20-02-103-004-0000 | 3936 S ELLIS AVE | Owned by City | - | RM-5 | 4 OAKLAND | Unverified | - |
| 20-02-103-018-0000 | 855 E OAKWOOD BLVD | Owned by City | - | RM-5 | 4 OAKLAND | Unverified | - |
| 20-16-207-017-0000 | 4836 S CHAMPLAIN AVE 857 E OAKWOOD BLVD | | - | RM-5 | 4 GRAND BOULEVARD | Unverified | - |
| 20-02-103-037-0000 | | | - | RM-5 | 4 OAKLAND 4 OAKLAND | Unverified Unverified | - |
| 20-02-103-042-0000 | 863 E OAKWOOD BLVD | Owned by City | - | B3-3 | | Verified | 9/27/1990 - |
| 20-02-121-012-0000 17-35-103-008-0000 | 1000 E 43RD ST 866 E OAKWOOD BLVD | Owned by City | - | B3-3 RM-5 | 4 OAKLAND 4 OAKLAND | Unverified | 9/27/1990 - |
| 17-35-103-008-0000 | 3906 S LAKE PARK AVE | Owned by City Owned by City | _ | RM-5 | 4 OAKLAND | Unverified | |
| 20-02-300-008-0000 | 4323 S COTTAGE GROVE AVE | Owned by City | _ | B1-1 | 4 KENWOOD | Unverified | |
| 20-02-300-021-0000 | 827 E 43RD ST | Owned by City | _ | B3-3 | 4 KENWOOD | Unverified | _ |
| 17-35-104-006-0000 | 3849 S LAKE PARK AVE | | | RM-5 | 4 OAKLAND | Unverified | _ |
| 20-03-217-016-0000 | 537 E BOWEN AVE | | - | RT-4 | 4 GRAND BOULEVARD | Unverified | _ |
| 20-02-102-012-0000 | 3983 S DREXEL BLVD | Owned by City | - | RM-5 | 4 OAKLAND | Unverified | |
| 20-03-211-001-0000 | 4015 S LANGLEY AVE | Owned by City | - | RT-4 | 4 GRAND BOULEVARD | Unverified | |
| 17-34-410-044-0000 | 762 E 37TH ST | Owned by City | - | RM-5 | 4 OAKLAND | Unverified | |
| 20-03-223-025-0000 | 536 E 43RD ST | Owned by City | - | RT-4 | 4 GRAND BOULEVARD | Unverified | - |
| 20-10-217-041-0000 | 510 E 50TH ST | Owned by City | - | RM-5 | 4 GRAND BOULEVARD | Verified | 9/15/1976 - |
| 20-10-226-039-0000 | 730 E 50TH PL | | - | RM-5 | 4 GRAND BOULEVARD | Unverified | - |
| 20-10-211-008-0000 | 4825 S ST LAWRENCE AVE | Owned by City | - | RM-5 | 4 GRAND BOULEVARD | Unverified | - |
| 20-10-214-006-0000 | 4812 S COTTAGE GROVE AVE | | - | C2-3 | 4 GRAND BOULEVARD | Unverified | |
| 20-03-426-036-0000 | 640 E 47TH ST | Owned by City | - | B1-1 | 4 GRAND BOULEVARD | Verified | 5/18/1999 - |
| 20-03-217-005-0000 | 515 E BOWEN AVE | Owned by City | - | RT-4 | 4 GRAND BOULEVARD | Unverified | - |
| 20-03-426-026-0000 | 4624 S LANGLEY AVE | Owned by City | - | RT-4 | 4 GRAND BOULEVARD | Unverified | - |
| 20-03-419-030-0000 20-03-225-041-0000 | 4547 S CHAMPLAIN AVE | O Willed by City | - | RT-4 | 4 GRAND BOULEVARD 4 GRAND BOULEVARD | Unverified | - |
| 20-03-226-055-0000 | 4240 S LANGLEY AVE | Owned by City | - | RT-4 | | Unverified | |
| 20-03-220-033-0000 | | Owned by City | | | | Unverified | - |
| | 702 E 43RD ST | Owned by City | - | RT-4 | 4 GRAND BOULEVARD | Unverified | |
| 20-03-227-032-0000 | 4232 S COTTAGE GROVE AVE | Owned by City | - | C1-3 | 4 GRAND BOULEVARD 4 GRAND BOULEVARD | Unverified | |
| 20-03-227-032-0000 20-03-420-037-0000 | 4232 S COTTAGE GROVE AVE 4553 S EVANS AVE | Owned by City Owned by City | - - - | C1-3 RT-4 | 4 GRAND BOULEVARD 4 GRAND BOULEVARD 4 GRAND BOULEVARD | Unverified Unverified | |
| 20-03-227-032-0000 20-03-420-037-0000 17-35-101-030-0000 | 4232 S COTTAGE GROVE AVE 4553 S EVANS AVE 3753 S ELLIS AVE | Owned by City Owned by City Owned by City | - - - | C1-3 | 4 GRAND BOULEVARD 4 GRAND BOULEVARD 4 GRAND BOULEVARD 4 OAKLAND | Unverified Unverified Verified | 2/28/1978 - 3/10/1978 - |
| 20-03-227-032-0000 20-03-420-037-0000 17-35-101-030-0000 20-03-214-030-0000 | 4232 S COTTAGE GROVE AVE 4553 S EVANS AVE | Owned by City Owned by City Owned by City Owned by City | - - - - | C1-3 RT-4 RM-5 RT-4 | 4 GRAND BOULEVARD 4 GRAND BOULEVARD 4 GRAND BOULEVARD 4 OAKLAND 4 GRAND BOULEVARD | Unverified Unverified Verified Verified | 3/10/1978 - |
| 20-03-227-032-0000 20-03-420-037-0000 17-35-101-030-0000 | 4232 S COTTAGE GROVE AVE 4553 S EVANS AVE 3753 S ELLIS AVE 610 E BOWEN AVE | Owned by City Owned by City Owned by City Owned by City Owned by City | - - - - | C1-3 RT-4 RM-5 | 4 GRAND BOULEVARD 4 GRAND BOULEVARD 4 GRAND BOULEVARD 4 OAKLAND | Unverified Unverified Verified Verified Partially Verified | |
| 20-03-227-032-0000 20-03-420-037-0000 17-35-101-030-0000 20-03-214-030-0000 17-16-241-026-0000 | 4232 S COTTAGE GROVE AVE 4553 S EVANS AVE 3753 S ELLIS AVE 610 E BOWEN AVE 415 S FINANCIAL PL | Owned by City Owned by City Owned by City Owned by City Owned by City | - - - - - | C1-3 RT-4 RM-5 RT-4 DC-16 | 4 GRAND BOULEVARD 4 GRAND BOULEVARD 4 GRAND BOULEVARD 4 OAKLAND 4 GRAND BOULEVARD 4 LOOP | Unverified Unverified Verified Verified | 3/10/1978 - 2/11/1951 - |
| 20-03-227-032-0000 20-03-420-037-0000 17-35-101-030-0000 20-03-214-030-0000 17-16-241-026-0000 17-35-102-034-0000 | 4232 S COTTAGE GROVE AVE 4553 S EVANS AVE 3753 S ELLIS AVE 610 E BOWEN AVE 415 S FINANCIAL PL 914 E 38TH ST | Owned by City | - - - - - - | C1-3 RT-4 RM-5 RT-4 DC-16 RM-5 | 4 GRAND BOULEVARD 4 GRAND BOULEVARD 4 GRAND BOULEVARD 4 OAKLAND 4 GRAND BOULEVARD 4 LOOP 4 OAKLAND | Unverified Unverified Verified Verified Partially Verified Partially Verified | 3/10/1978 - 2/11/1951 - |
| 20-03-227-032-0000 20-03-420-037-0000 17-35-101-030-0000 20-03-214-030-0000 17-16-241-026-0000 17-35-102-034-0000 20-03-218-035-0000 | 4232 S COTTAGE GROVE AVE 4553 5 EVANS AVE 3753 S ELIIS AVE 610 E BOWEN AVE 415 S FINANCIAL PL 914 E 38TH ST 614 E 42ND ST | Owned by City | - - - - - - - - - | C1-3 RT-4 RM-5 RT-4 DC-16 RM-5 RT-4 | 4 GRAND BOULEVARD 4 GRAND BOULEVARD 4 GRAND BOULEVARD 4 OAKLAND 4 GRAND BOULEVARD 4 LOOP 4 OAKLAND 4 GRAND BOULEVARD 4 GRAND BOULEVARD | Unverified Unverified Verified Verified Partially Verified Partially Verified Verified Unverified Unverified | 3/10/1978 - 2/11/1951 - |
| 20-03-227-032-0000 20-03-420-037-0000 17-35-101-030-0000 17-16-241-026-0000 17-35-102-034-0000 20-03-218-035-0000 17-16-235-022-0000 20-02-103-006-00000 20-02-300-010-0000 | 4232 S COTTAGE GROVE AVE 4553 S EVANS AVE 3753 S ELIIS AVE 610 E BOWEN AVE 415 S FINANCIAL PL 914 E 38TH 5T 614 E 42ND ST 12 W VAN BUREN ST 3941 S ELIIS AVE 4331 S COTTAGE GROVE AVE | Owned by City Owned by City | - | C1-3 RT-4 RM-5 RT-4 DC-16 RM-5 RT-4 DX-16 RM-5 B1-1 | 4 GRAND BOULEVARD 4 GRAND BOULEVARD 4 GRAND BOULEVARD 4 OAKLAND 4 GRAND BOULEVARD 4 LOOP 4 OAKLAND 4 GRAND BOULEVARD 4 LOOP 4 LOOP 4 OAKLAND 4 KENWOOD | Unverified Unverified Verified Verified Partially Verified Partially Verified Verified Unverified Unverified Unverified Unverified | 3/10/1978 - 2/11/1951 - |
| 20-03-227-032-0000 20-03-420-037-0000 17-35-101-030-0000 17-16-241-026-0000 17-35-102-034-0000 20-03-218-035-0000 17-16-235-022-0000 20-02-103-006-00000 20-02-300-010-00000 17-35-104-011-00000 | 4232 S COTTAGE GROVE AVE 4553 S EVANS AVE 3753 S ELLIS AVE 610 E BOWEN AVE 415 S FINANCIAL PL 914 E 38TH ST 1614 E 42ND ST 12 W VAN BUREN ST 3941 S ELLIS AVE 4331 S COTTAGE GROVE AVE 3865 S LAKE PARK AVE | Owned by City Owned by City | - - | C1-3 RT-4 RM-5 RT-4 DC-16 RM-5 RT-4 DX-16 RM-5 B1-1 POS-2 | 4 GRAND BOULEVARD 4 GRAND BOULEVARD 4 GRAND BOULEVARD 4 OAKLAND 4 GRAND BOULEVARD 4 LOOP 4 OAKLAND 4 GRAND BOULEVARD 4 LOOP 4 OAKLAND 4 KENWOOD 4 OAKLAND 4 KENWOOD 4 OAKLAND | Unverified Unverified Verified Verified Partially Verified Partially Verified Verified Unverified Unverified Unverified Unverified Unverified Unverified | 3/10/1978 - 2/11/1951 - |
| 20-03-227-032-0000 20-03-420-037-0000 17-35-101-030-0000 20-03-214-030-0000 17-16-241-026-0000 17-35-102-034-0000 20-03-218-035-0000 17-16-235-022-0000 20-02-103-006-0000 20-02-300-010-0000 17-35-104-0110-0000 20-03-06-023-0000 | 4232 S COTTAGE GROVE AVE 4553 S EVANS AVE 5153 S EVANS AVE 610 E BOWEN AVE 610 E BOWEN AVE 415 S FINANCIAL PL 914 E 38TH ST 614 E 42ND ST 12 W VAN BUREN ST 3941 S ELLIS AVE 4331 S COTTAGE GROVE AVE 3365 S LAKE PARK AVE 736 E 44TH ST | Owned by City Owned by City | - - | C1-3 RT-4 RM-5 RT-4 DC-16 RM-5 RT-4 DX-16 RM-5 B1-1 POS-2 RT-4 | 4 GRAND BOULEVARD 4 GRAND BOULEVARD 4 GRAND BOULEVARD 4 OAKLAND 4 GRAND BOULEVARD 4 LOOP 4 OAKLAND 4 GRAND BOULEVARD 4 LOOP 4 LOOP 4 OAKLAND 4 KENWOOD 4 OAKLAND 4 OAKLAND 4 GRAND BOULEVARD | Unverified Unverified Verified Verified Partially Verified Partially Verified Verified Unverified Unverified Unverified Unverified Unverified Unverified Unverified Unverified | 3/10/1978 - 2/11/1951 - |
| 20-03-227-032-0000 20-03-420-037-0000 17-35-101-030-0000 17-16-241-026-0000 17-35-102-034-0000 17-16-235-022-0000 20-03-218-035-0000 17-16-235-022-0000 20-02-103-006-0000 20-02-103-104-010-0000 17-35-104-010-0000 20-03-000 | 4232 S COTTAGE GROVE AVE 4553 S EVANS AVE 3753 S ELLIS AVE 610 E BOWEN AVE 415 S FINANCIAL PL 914 E 38TH 5T 614 E 42ND ST 12 W VAN BUREN ST 3941 S ELLIS AVE 4331 S COTTAGE GROVE AVE 3865 S LAKE PARK AVE 736 E 44TH ST 4462 S BERKELEY AVE | Owned by City | - - | C1-3 RT-4 RM-5 RT-4 DC-16 RM-5 RT-4 DX-16 RM-5 B1-1 POS-2 RT-4 | 4 GRAND BOULEVARD 4 GRAND BOULEVARD 4 GRAND BOULEVARD 4 OAKLAND 4 GRAND BOULEVARD 4 LOOP 4 OAKLAND 4 GRAND BOULEVARD 4 LOOP 4 OAKLAND 4 KENWOOD 4 OAKLAND 4 KENWOOD 4 GRAND BOULEVARD 4 KENWOOD 4 GRAND BOULEVARD 4 KENWOOD | Unverified Unverified Verified Verified Partially Verified Verified Unverified | 3/10/1978 - 2/11/1951 - |
| 20-03-227-032-0000 20-03-420-037-0000 17-35-101-030-0000 17-16-241-026-0000 17-35-102-034-0000 20-03-218-035-0000 17-16-235-022-0000 20-02-103-006-0000 20-03-218-035-0000 17-35-104-010-0000 20-03-406-023-0000 20-03-406-023-0000 20-03-406-025-0000 20-03-406-026-0000 | 4232 S COTTAGE GROVE AVE 4553 S EVANS AVE 3753 S ELLIS AVE 610 E BOWEN AVE 415 S FINANCIAL PL 914 E 38TH ST 12 W VAN BUREN ST 3941 S ELLIS AVE 4331 S COTTAGE GROVE AVE 3865 S LAKE PARK AVE 736 E 44TH ST | Owned by City | - - - - - | C1-3 RT-4 RM-5 RT-4 DC-16 RM-5 RT-4 DX-16 RM-5 B1-1 POS-2 RT-4 RT-4 RT-4 | 4 GRAND BOULEVARD 4 GRAND BOULEVARD 4 ORAND BOULEVARD 4 OAKLAND 4 GRAND BOULEVARD 4 LOOP 4 OAKLAND 4 GRAND BOULEVARD 4 LOOP 4 OAKLAND 4 KENWOOD 4 OAKLAND 4 GRAND BOULEVARD 4 GRAND BOULEVARD 4 GRAND BOULEVARD 4 GRAND BOULEVARD 4 KENWOOD 4 GRAND BOULEVARD 4 GRAND BOULEVARD | Unverified Unverified Verified Verified Partially Verified Partially Verified Verified Unverified | 3/10/1978 - 2/11/1951 - |
| 20-03-227-032-0000 20-03-220-037-0000 17-35-101-030-0000 20-03-214-030-0000 17-16-241-026-0000 17-36-102-034-0000 20-03-218-035-0000 17-16-235-022-0000 20-02-103-006-0000 20-02-300-010-0000 20-03-010-0000 20-03-040-032-0000 20-03-406-032-0000 20-03-406-032-0000 20-03-19-035-0000 | 4232 S COTTAGE GROVE AVE 4553 S EVANS AVE 5153 S EVANS AVE 610 E BOWEN AVE 610 E BOWEN AVE 415 S FINANCIAL PL 914 E 38TH ST 614 E 42ND ST 12 W VAN BUREN ST 3941 S ELLIS AVE 4331 S COTTAGE GROVE AVE 3365 S LAKE PARK AVE 736 E 44TH ST 4462 S BERKELEY AVE 744 E 44TH ST 724 E 42ND ST | Owned by City | - - | C1-3 RT-4 RM-5 RT-4 DC-16 RM-5 RT-4 DX-16 RM-5 B1-1 POS-2 RT-4 RT-4 RT-4 | 4 GRAND BOULEVARD 4 GRAND BOULEVARD 4 GRAND BOULEVARD 4 OAKLAND 4 GRAND BOULEVARD 4 OAKLAND 4 GRAND BOULEVARD 4 LOOP 4 OAKLAND 4 KENWOOD 4 OAKLAND 4 GRAND BOULEVARD | Unverified Unverified Verified Verified Partially Verified Partially Verified Verified Unverified | 3/10/1978 - 2/11/1951 - |
| 20-03-227-032-0000 20-03-420-037-0000 17-35-101-030-0000 20-03-214-030-0000 17-16-241-026-0000 17-35-102-034-0000 17-16-235-022-0000 20-02-103-006-0000 20-02-103-006-0000 20-02-300-010-0000 17-35-104-010-0000 20-03-406-028-0000 20-03-406-026-0000 20-03-406-026-0000 20-03-310-010-0000 17-35-101-016-0000 | 4232 S COTTAGE GROVE AVE 4553 S EVANS AVE 3753 S ELLIS AVE 610 E BOWEN AVE 415 S FINANCIAL PL 914 E 38TH ST 614 E 42ND ST 12 W VAN BUREN ST 3941 S ELLIS AVE 4331 S COTTAGE GROVE AVE 3865 S LAKE PARK AVE 736 E 44TH ST 4462 S BERKELEY AVE 744 E 44TH ST 724 E 42ND ST 3723 S ELLIS AVE | Owned by City | - - - - - | C1-3 RT-4 RM-5 RT-4 DC-16 RM-5 RT-4 DX-16 RM-5 B1-1 POS-2 RT-4 RT-4 RT-4 RT-4 RT-4 RM-5 | 4 GRAND BOULEVARD 4 GRAND BOULEVARD 4 GRAND BOULEVARD 4 OAKLAND 4 GRAND BOULEVARD 4 OAKLAND 4 GRAND BOULEVARD 4 LOOP 4 OAKLAND 4 KENWOOD 4 OAKLAND 4 KENWOOD 4 GRAND BOULEVARD 4 KENWOOD 4 GRAND BOULEVARD | Unverified Unverified Verified Verified Partially Verified Verified Unverified | 3/10/1978 - 2/11/1951 - |
| 20-03-227-032-0000 20-03-420-037-0000 17-35-101-030-0000 17-16-241-026-0000 17-16-241-026-0000 17-16-235-022-0000 20-03-218-035-0000 17-16-235-022-0000 20-02-300-010-0000 20-03-3104-010-0000 20-03-406-023-0000 20-03-406-023-0000 20-03-219-035-0000 20-03-219-035-0000 17-35-101-106-0000 17-35-101-106-0000 | 4232 S COTTAGE GROVE AVE 4553 S EVANS AVE 3753 S ELLIS AVE 610 E BOWEN AVE 415 S FINANCIAL PL 914 E 38TH ST 12 W VAN BUREN ST 3941 S ELLIS AVE 4331 S COTTAGE GROVE AVE 3865 S LAKE PARK AVE 736 E 44TH ST 724 E 44TH ST 724 E 42ND ST 3723 S ELLIS AVE 3757 S ELLIS AVE | Owned by City | - - - - - - - - | C1-3 RT-4 RM-5 RT-4 DC-16 RM-5 RT-4 DC-16 RM-5 B1-1 POS-2 RT-4 RT-4 RT-4 RT-4 RT-4 RT-4 RT-5 RM-5 RM-5 | 4 GRAND BOULEVARD 4 GRAND BOULEVARD 4 OAKLAND 4 OAKLAND 6 GRAND BOULEVARD 4 CARND BOULEVARD 4 CARND BOULEVARD 4 GRAND BOULEVARD 4 LOOP 4 OAKLAND 4 KENWOOD 4 OAKLAND 4 KENWOOD 4 CRAND BOULEVARD 4 KENWOOD 4 GRAND BOULEVARD 4 KENWOOD 4 GRAND BOULEVARD 4 GRAND BOULEVARD 4 GRAND BOULEVARD 4 GRAND BOULEVARD 4 OAKLAND 4 OAKLAND | Unverified Unverified Verified Verified Partially Verified Partially Verified Verified Unverified | 3/10/1978 - 2/11/1951 - |
| 20-03-227-032-0000 20-03-220-032-0000 17-35-101-030-0000 17-16-241-026-0000 17-16-241-026-0000 17-16-235-022-0000 20-03-218-035-0000 17-16-235-022-0000 20-02-103-006-0000 20-02-300-010-0000 20-02-307-065-0000 20-02-307-065-0000 20-03-219-035-0000 17-35-101-0116-0000 17-35-101-0116-0000 17-35-101-0116-0000 17-35-101-0116-0000 17-35-101-0116-0000 17-35-101-0116-0000 17-35-101-0116-0000 17-35-101-0116-0000 | 4232 S COTTAGE GROVE AVE 4553 S EVANS AVE 5353 S EVANS AVE 610 E BOWEN AVE 610 E BOWEN AVE 415 S FINANCIAL PL 914 E 38TH ST 614 E 42ND ST 12 W VAN BUREN ST 3941 S ELLIS AVE 4331 S COTTAGE GROVE AVE 3365 S LAKE PARK AVE 736 E 44TH ST 744 E 44TH ST 744 E 44TH ST 774 E 42ND ST 3723 S ELLIS AVE 3755 S ELLIS AVE 3756 S LAKE PARK AVE | Owned by City | - - - - - | C1-3 RT-4 RM-5 RM-5 RT-4 DC-16 RM-5 RT-4 DX-16 RM-5 B1-1 POS-2 RT-4 RT-4 RT-4 RT-4 RT-4 RM-5 RM-5 RM-5 RM-5 | 4 GRAND BOULEVARD 4 GRAND BOULEVARD 4 GRAND BOULEVARD 4 OAKLAND 4 GRAND BOULEVARD 4 OAKLAND 4 GRAND BOULEVARD 4 LOOP 4 OAKLAND 4 CAND 4 OAKLAND 4 GRAND BOULEVARD 4 OAKLAND 4 OAKLAND 4 OAKLAND 4 OAKLAND 4 OAKLAND | Unverified Unverified Verified Verified Verified Partially Verified Verified Unverified | 3/10/1978 - 2/11/1951 - |
| 20-03-227-032-0000 20-03-420-037-0000 17-35-101-030-0000 20-03-214-030-0000 17-16-241-026-0000 17-35-102-034-0000 17-16-235-022-0000 20-02-130-006-0000 20-02-300-010-0000 17-35-104-010-0000 20-03-406-028-0000 20-03-406-026-0000 20-03-406-026-0000 20-03-101-010-0000 17-35-101-010-0000 17-35-101-010-0000 17-35-101-010-0000 17-35-101-010-0000 20-011-101-010000 | 4232 S COTTAGE GROVE AVE 4553 S EVANS AVE 3753 S ELLIS AVE 610 E BOWEN AVE 415 S FINANCIAL PL 914 E 38TH ST 614 E 42ND ST 12 W VAN BUREN ST 3941 S ELLIS AVE 4331 S COTTAGE GROVE AVE 3865 S LAKE PARK AVE 736 E 44TH ST 4462 S BERKELEY AVE 744 E 42TH ST 724 E 42ND ST 3753 E LLIS AVE 3757 S ELLIS AVE 3757 S ELLIS AVE 3756 S LAKE PARK AVE 4734 S INGLESIDE AVE | Owned by City | - - - - - - - - | C1-3 RT-4 DC-16 RM-5 RT-4 DC-16 RM-5 B1-1 POS-2 RT-4 RT-4 RT-4 RT-4 RT-4 RT-4 RT-4 RT-4 | 4 GRAND BOULEVARD 4 GRAND BOULEVARD 4 GRAND BOULEVARD 4 OAKLAND 4 GRAND BOULEVARD 4 LOOP 4 OAKLAND 4 GRAND BOULEVARD 4 LOOP 4 OAKLAND 4 KENWOOD 4 OAKLAND 4 KENWOOD 4 GRAND BOULEVARD 4 KENWOOD 4 GRAND BOULEVARD 4 GRAND BOULEVARD 4 GRAND BOULEVARD 4 GRAND BOULEVARD 4 OAKLAND | Unverified Unverified Verified Verified Verified Partially Verified Verified Unverified | 3/10/1978 - 2/11/1951 - |
| 20-03-227-032-0000 20-03-420-037-0000 17-35-101-030-0000 17-16-241-026-0000 17-16-241-026-0000 17-16-235-022-0000 20-03-218-035-0000 17-16-235-022-0000 20-02-300-010-0000 20-03-306-0000 20-03-406-023-0000 20-03-406-025-0000 20-03-406-025-0000 21-35-101-016-0000 17-35-101-016-0000 17-35-101-016-0000 17-35-101-016-0000 17-35-101-016-0000 17-35-101-016-0000 17-35-101-018-0000 20-11-101-013-0000 20-11-110-113-0000 | 4232 S COTTAGE GROVE AVE 4553 S EVANS AVE 3753 S ELLIS AVE 610 E BOWEN AVE 415 S FINANCIAL PL 914 E 38TH ST 614 E 42ND ST 12 W VAN BUREN ST 3941 S ELLIS AVE 4331 S COTTAGE GROVE AVE 3865 S LAKE PARK AVE 736 E 44TH ST 724 E 42ND ST 724 E 42ND ST 724 E 42ND ST 3723 S ELLIS AVE 3756 S LAKE PARK AVE 4745 S DERKELEY AVE 5757 S ELLIS AVE 3756 S LAKE PARK AVE 4746 S S LAKE PARK AVE 47474 S INGLESIOE AVE 5031 S WOODLAWN AVE | Owned by City | - - - - - - - - | C1-3 RT-4 DC-16 RM-5 RT-4 DX-16 RM-5 B1-1 POS-2 RT-4 RT-4 RT-4 RT-4 RT-4 RT-5 RM-5 RM-5 RM-5 RM-5 RM-5 RM-5 RM-5 RM | 4 GRAND BOULEVARD 4 GRAND BOULEVARD 4 OAKLAND 4 GRAND BOULEVARD 4 OAKLAND 4 GRAND BOULEVARD 4 COAKLAND 4 GRAND BOULEVARD 4 LOOP 4 OAKLAND 4 KENWOOD 4 OAKLAND 4 KENWOOD 4 GRAND BOULEVARD 4 KENWOOD 4 GRAND BOULEVARD 4 KENWOOD 4 GRAND BOULEVARD 4 GRAND BOULEVARD 4 GRAND BOULEVARD 4 OAKLAND 4 KENWOOD 4 KENWOOD | Unverified Unverified Verified Verified Verified Partially Verified Verified Unverified | 3/10/1978 - 2/11/1951 - |
| 20-03-227-032-0000 20-03-420-037-0000 17-35-101-030-0000 20-03-214-030-0000 17-16-241-026-0000 17-35-102-034-0000 17-16-235-022-0000 20-03-218-035-0000 17-35-104-010-0000 17-35-104-010-0000 20-03-406-028-0000 20-03-406-026-0000 20-03-406-026-0000 21-35-101-013-0000 17-35-101-016-0000 17-35-101-013-10000 17-35-101-013-0000 20-11-101-013-0000 | 4232 S COTTAGE GROVE AVE 4553 S EVANS AVE 3753 S ELLIS AVE 610 E BOWEN AVE 415 S FINANCIAL PL 914 E 38TH ST 614 E 42ND ST 12 W VAN BUREN ST 3941 S ELLIS AVE 4331 S COTTAGE GROVE AVE 3865 S LAKE PARK AVE 736 E 44TH ST 4462 S BERKELEY AVE 744 E 42TH ST 724 E 42ND ST 3753 E LLIS AVE 3757 S ELLIS AVE 3757 S ELLIS AVE 3756 S LAKE PARK AVE 4734 S INGLESIDE AVE | Owned by City | - - - - - - - - | C1-3 RT-4 DC-16 RM-5 RT-4 DC-16 RM-5 B1-1 POS-2 RT-4 RT-4 RT-4 RT-4 RT-4 RT-4 RT-4 RT-4 | 4 GRAND BOULEVARD 4 GRAND BOULEVARD 4 GRAND BOULEVARD 4 OAKLAND 4 GRAND BOULEVARD 4 LOOP 4 OAKLAND 4 GRAND BOULEVARD 4 LOOP 4 OAKLAND 4 KENWOOD 4 OAKLAND 4 KENWOOD 4 GRAND BOULEVARD 4 KENWOOD 4 GRAND BOULEVARD 4 GRAND BOULEVARD 4 GRAND BOULEVARD 4 GRAND BOULEVARD 4 OAKLAND | Unverified Unverified Verified Verified Verified Partially Verified Verified Unverified | 3/10/1978 - 2/11/1951 - |
| 20-03-227-032-0000 20-03-220-037-0000 17-35-101-030-0000 20-03-214-030-0000 17-16-241-026-0000 17-36-210-034-0000 20-03-218-035-0000 17-16-235-022-0000 20-02-103-006-0000 20-02-300-010-0000 20-02-307-065-0000 20-02-307-065-0000 20-03-219-035-0000 17-35-101-011-010000 17-35-101-011-010000 17-35-101-011-010000 20-11-101-011-0000 20-11-101-011-0000 20-11-101-011-0000 | 4232 S COTTAGE GROVE AVE 4553 S EVANS AVE 4553 S EVANS AVE 5135 S EVANS AVE 610 E BOWEN AVE 415 S FINANCIAL PL 914 E 38TH ST 614 E 42ND ST 12 W VAN BUREN ST 3941 S ELLIS AVE 4331 S COTTAGE GROVE AVE 4381 S COTTAGE GROVE AVE 736 E 44TH ST 4462 S BERKELEY AVE 744 E 44TH ST 724 E 42ND ST 3723 S ELLIS AVE 3755 S ELLIS AVE 3756 S LAKE PARK AVE 4734 S INGLESIDE AVE 6031 S WOODLAWN AVE 4739 S COTTAGE GROVE AVE | Owned by City | - - - - - - - - | C1-3 RT-4 DC-16 RM-5 RT-4 DC-16 RM-5 B1-1 POS-2 RT-4 RT-4 RT-4 RT-4 RT-4 RM-5 RM-5 RM-5 RM-5 RM-5 RM-5 RM-5 RM-5 | 4 GRAND BOULEVARD 4 GRAND BOULEVARD 4 GRAND BOULEVARD 4 OAKLAND 4 GRAND BOULEVARD 4 LOOP 4 OAKLAND 4 GRAND BOULEVARD 4 LOOP 4 OAKLAND 4 KENWOOD 4 OAKLAND 4 GRAND BOULEVARD 4 OAKLAND 4 OAKLAND 4 OAKLAND 4 OAKLAND 4 OAKLAND 4 KENWOOD 4 KENWOOD 4 KENWOOD | Unverified Unverified Verified Verified Verified Partially Verified Verified Verified Unverified | 3/10/1978 - 2/11/1951 - |
| 20-03-227-032-0000 20-03-420-037-0000 17-35-101-030-0000 20-03-214-030-0000 17-16-241-026-0000 17-36-2034-0000 20-03-218-035-0000 17-16-235-022-0000 20-02-103-006-0000 20-02-300-010-0000 17-35-104-010-0000 20-03-406-026-0000 20-03-406-026-0000 20-03-406-026-0000 17-35-101-016-0000 17-35-101-019-0000 17-35-101-019-0000 20-11-101-013-0000 20-11-110-017-0000 20-11-110-017-0000 20-11-110-017-0000 20-11-110-017-0000 20-03-245-002-0000 | 4232 S COTTAGE GROVE AVE 4553 S EVANS AVE 3753 S ELLIS AVE 610 E BOWEN AVE 415 S FINANCIAL PL 914 E 38TH ST 614 E 42ND ST 12 W VAN BUREN ST 3941 S ELLIS AVE 4331 S COTTAGE GROVE AVE 43865 S LAKE PARK AVE 736 E 44TH ST 4462 S BERKELEY AVE 744 E 42TH ST 724 E 42ND ST 3753 E LLIS AVE 3757 S ELLIS AVE 3757 S ELLIS AVE 3757 S ELLIS AVE 4734 S INGLESIDE AVE 5031 S WOODLAWN AVE 4739 S COTTAGE GROVE AVE 4615 S ST LAWRENCE AVE | Owned by City | - - - - - - - - | C1-3 RT-4 DC-16 RM-5 RT-4 DX-16 RM-5 B1-1 POS-2 RT-4 RT-4 RT-4 RT-4 RT-4 RT-4 RM-5 RM-5 RM-5 RM-5 RM-5 RM-5 RM-5 RM-5 | 4 GRAND BOULEVARD 4 GRAND BOULEVARD 4 GRAND BOULEVARD 4 OAKLAND 4 GRAND BOULEVARD 4 LOOP 4 OAKLAND 4 GRAND BOULEVARD 4 LOOP 4 OAKLAND 4 CARND BOULEVARD 4 CARND BOULEVARD 4 KENWOOD 4 GRAND BOULEVARD 4 GRAND BOULEVARD 4 GRAND BOULEVARD 4 OAKLAND 4 CARND BOULEVARD 4 KENWOOD 4 GRAND BOULEVARD | Unverified Unverified Verified Verified Verified Partially Verified Verified Unverified | 3/10/1978 - 2/11/1951 - |
| 20-03-227-032-0000 20-03-220-037-0000 17-35-101-030-0000 17-16-241-026-0000 17-16-241-026-0000 17-16-241-026-0000 17-16-235-022-0000 20-03-218-035-0000 20-03-218-035-0000 20-03-00-010-0000 20-03-00-010-0000 20-03-406-023-0000 20-03-219-035-0000 20-03-219-035-0000 17-35-101-016-0000 17-35-101-016-0000 17-35-101-016-0000 17-35-101-016-0000 17-35-101-010-0000 20-11-121-217-0000 20-11-101-017-0000 20-11-100-017-0000 20-03-425-002-0000 | 4232 S COTTAGE GROVE AVE 4553 S EVANS AVE 3753 S ELLIS AVE 610 E BOWEN AVE 415 S FINANCIAL PL 914 E 38TH ST 614 E 42ND ST 12 W VAN BUREN ST 3941 S ELLIS AVE 4331 S COTTAGE GROVE AVE 43815 S LAKE PARK AVE 736 E 44TH ST 4462 S BERKELEY AVE 744 E 42TH ST 724 E 42ND ST 3753 E LLIS AVE 3757 S ELLIS AVE 3757 S ELLIS AVE 4734 S INGLESIDE AVE 5031 S WOODLAWN AVE 4739 S COTTAGE GROVE AVE 4616 S CHAMPLAIN AVE 4616 S CHAMPLAIN AVE 4616 S CHAMPLAIN AVE 4628 LANGLEY AVE 46335 S LAWENCE AVE 46335 S LAWENCE AVE 46335 S LAWENCE AVE 46335 S LAWENCE AVE 46335 S LANGLEY AVE | Owned by City | - - - - - - - - | C1-3 RT-4 DC-16 RT-4 DC-16 RT-5 RT-4 DX-16 B1-1 POS-2 RT-4 RT-4 RT-4 RT-4 RT-4 RT-4 RT-4 RT-4 | 4 GRAND BOULEVARD 4 GRAND BOULEVARD 4 GRAND BOULEVARD 4 OAKLAND 4 GRAND BOULEVARD 4 LOOP 4 OAKLAND 4 GRAND BOULEVARD 4 LOOP 4 OAKLAND 4 KENWOOD 4 CARAND 6 GRAND BOULEVARD 4 KENWOOD 5 GRAND BOULEVARD 6 GRAND BOULEVARD 7 OAKLAND 7 OAKLAND 8 OAKLAND 8 OAKLAND 9 OAKLAND | Unverified Unverified Verified Verified Verified Partially Verified Partially Verified Verified Unverified | 3/10/1978 - 2/11/1951 - |
| 20-03-227-032-0000 20-03-220-037-0000 17-35-101-030-0000 17-16-241-026-0000 17-16-241-026-0000 17-16-241-026-0000 17-16-235-022-0000 20-03-218-035-0000 20-03-218-035-0000 20-03-010-0000 20-03-00-010-0000 20-03-0406-023-0000 20-03-406-023-0000 20-03-219-035-0000 17-35-101-016-0000 17-35-101-016-0000 17-35-101-016-0000 17-35-101-016-0000 17-35-101-016-0000 20-03-249-031-0000 20-11-121-2127-0000 20-11-101-017-0000 20-03-425-017-0000 20-03-425-017-0000 20-03-425-017-0000 20-03-425-017-0000 20-03-425-017-0000 20-03-405-010-0000 20-03-405-010-0000 20-03-201-055-0000 | 4232 S COTTAGE GROVE AVE 4553 S EVANS AVE 5353 S EVANS AVE 610 E BOWEN AVE 610 E BOWEN AVE 415 S FINANCIAL PL 914 E 38TH ST 614 E 42ND ST 12 W VAN BUREN ST 3941 S ELLIS AVE 4331 S COTTAGE GROVE AVE 4331 S COTTAGE GROVE AVE 736 E 44TH ST 4462 S BERKELEY AVE 744 E 44TH ST 724 E 42ND ST 3723 S ELLIS AVE 3755 S ELLIS AVE 3755 S ELLIS AVE 3756 S LAKE PARK AVE 4734 S INGLESIDE AVE 6031 S WOODDLAWN AVE 4739 S COTTAGE GROVE AVE 4615 S ST LAWERNEC AVE 4616 S CHAMPLAIN AVE 4329 S LANGLEY AVE 4335 S LANGLEY AVE 4335 S LANGLEY AVE 4335 S LANGLEY AVE | Owned by City | - - - - - - - - | C1-3 RT-4 DC-16 RT-4 DC-16 RT-5 RT-4 DX-16 RM-5 B1-1 POS-2 RT-4 RT-4 RT-4 RT-4 RT-4 RT-5 RM-5 RM-5 RM-5 RM-5 RM-5 RM-5 RM-5 RM | 4 GRAND BOULEVARD 4 OAKLAND 4 GRAND BOULEVARD | Unverified Unverified Verified Verified Verified Verified Partially Verified Verified Unverified | 3/10/1978 - 2/11/1951 - |
| 20-03-227-032-0000 20-03-220-037-0000 17-36-101-030-0000 17-16-241-026-0000 17-16-241-026-0000 17-16-241-026-0000 17-16-235-022-0000 20-03-218-035-0000 21-03-006-0000 20-02-103-006-0000 20-02-300-010-0000 20-03-300-010-0000 20-03-406-023-0000 20-03-219-035-0000 17-35-104-011-0000 20-03-219-035-0000 17-35-101-011-010000 17-35-101-011-010000 20-11-101-011-0000 20-11-101-011-0000 20-11-101-011-0000 20-11-101-011-0000 20-11-011-011-0000 20-03-425-017-0000 20-03-425-017-0000 20-03-405-011-0000 20-03-405-011-0000 20-03-405-011-0000 20-03-405-011-0000 20-03-405-011-0000 20-03-26-010-0000 20-03-226-012-0000 20-03-226-012-0000 | 4232 S COTTAGE GROVE AVE 4553 S EVANS AVE 4553 S EVANS AVE 610 E BOWEN AVE 610 E BOWEN AVE 415 S FINANCIAL PL 914 E 38TH ST 614 E 42ND ST 12 W VAN BUREN ST 3941 S ELUS AVE 4331 S COTTAGE GROVE AVE 4331 S COTTAGE GROVE AVE 3865 S LAKE PARK AVE 736 E 44TH ST 4462 S BERKELEY AVE 744 E 44TH ST 724 E 42ND ST 3723 S ELUIS AVE 3756 S LAKE PARK AVE 4734 S INGLESIDE AVE 6734 S INGLESIDE AVE 6735 S T LAWENCE AVE 4745 S COTTAGE GROVE AVE 4615 S ST LAWRENCE AVE 4329 S LANGLEY AVE 4335 S LANGLEY AVE 651 E PERSHING RD 710 E 43R0 ST | Owned by City | - - - - - - - - | C1-3 RT-4 DC-16 RT-4 DC-16 RT-5 RT-4 DX-16 RM-5 B1-1 POS-2 RT-4 RT-4 RT-4 RT-4 RM-5 RM-5 RM-5 RM-5 RM-5 RM-5 RM-5 RM-5 | 4 GRAND BOULEVARD 4 GRAND BOULEVARD 4 GRAND BOULEVARD 4 OAKLAND 4 GRAND BOULEVARD 4 LOOP 4 OAKLAND 4 GRAND BOULEVARD 4 LOOP 4 OAKLAND 4 KENWOOD 4 OAKLAND 4 GRAND BOULEVARD 4 GRAND BOULEVARD 4 GRAND BOULEVARD 4 GRAND BOULEVARD 4 OAKLAND 4 OAKLAND 4 OAKLAND 4 OAKLAND 4 OAKLAND 4 OAKLAND 6 OAKLAND 6 OAKLAND 7 OAKLAND 7 OAKLAND 8 OAKLAND 8 OAKLAND 9 OAKLAND | Unverified Unverified Verified Verified Verified Partially Verified Verified Verified Unverified | 3/10/1978 - 2/11/1951 - |
| 20-03-227-032-0000 20-03-420-037-0000 17-35-101-030-0000 20-03-214-030-0000 17-16-241-026-0000 17-36-2034-0000 20-03-218-035-0000 17-16-235-022-0000 20-02-103-006-0000 20-02-300-010-0000 17-35-104-010-0000 20-03-406-023-0000 20-03-406-026-0000 20-03-406-036-0000 17-35-101-016-0000 17-35-101-016-0000 17-35-101-016-0000 17-35-101-016-0000 17-35-101-016-0000 20-03-219-05-0000 20-03-219-05-0000 20-03-219-05-0000 20-03-425-017-0000 20-03-405-010-0000 20-03-405-013-0000 20-03-405-013-0000 20-03-405-013-0000 20-03-405-013-0000 20-03-201-055-00000 20-03-420-010-0000 20-03-420-010-0000 20-03-420-010-0000 20-03-420-010-0000 20-03-420-010-0000 20-03-420-010-0000 20-03-420-010-0000 20-03-420-010-0000 20-03-420-010-0000 20-03-420-010-0000 20-03-420-010-0000 20-03-420-010-0000 | 4232 S COTTAGE GROVE AVE 4553 S EVANS AVE 3753 S ELLIS AVE 610 E BOWEN AVE 415 S FINANCIAL PL 914 E 38TH ST 614 E 42ND ST 12 W VAN BUREN ST 3941 S ELLIS AVE 4331 S COTTAGE GROVE AVE 43815 S LAKE PARK AVE 736 E 44TH ST 4462 S BERKELEY AVE 744 E 42TH ST 724 E 42ND ST 3723 S ELLIS AVE 3757 S ELLIS AVE 3757 S ELLIS AVE 4734 S INGLESIDE AVE 5031 S WOODLAWN AVE 4739 S COTTAGE GROVE AVE 4616 S CHAMPLAIN AVE 4329 S LANGLEY AVE 4335 S LANGLEY AVE 651 E PERSHING RD 710 E 43RD ST 4556 S COTTAGE GROVE AVE | Owned by City | | C1-3 RT-4 DC-16 RT-4 DC-16 RT-5 RT-4 DX-16 B1-1 POS-2 RT-4 RT-4 RT-4 RT-4 RT-4 RT-4 RT-4 RT-4 | 4 GRAND BOULEVARD 4 KENWOOD 4 GAKLAND 4 KENWOOD 4 GRAND BOULEVARD 4 GRAND BOULEVARD 4 OAKLAND 4 CARAND BOULEVARD 4 GRAND BOULEVARD 4 GRAND BOULEVARD 4 KENWOOD 4 KENWOOD 4 KENWOOD 4 KENWOOD 4 KENWOOD 4 GRAND BOULEVARD | Unverified Unverified Verified Verified Verified Partially Verified Verified Unverified | 3/10/1978 - 2/11/1951 - 4/19/1976 |
| 20-03-227-032-0000 20-03-227-032-0000 17-35-101-030-0000 17-16-241-026-0000 17-16-241-026-0000 17-16-241-026-0000 17-16-235-022-0000 20-03-218-035-0000 20-03-208-010-0000 20-03-006-0000 20-03-006-0000 20-03-006-0000 20-03-218-035-0000 17-35-101-016-0000 17-35-101-016-0000 17-35-101-016-0000 17-35-101-016-0000 20-13-05-0000 20-03-290-03-000 20-03-290-03-000 20-03-290-03-000 20-03-05-0000 20-03-05-0000 20-03-05-0000 20-03-05-0000 20-03-05-0000 20-03-20-0000 20-03-20-0000 20-03-20-0000 20-03-20-0000 20-03-20-0000 20-03-20-0000 20-03-20-0000 20-03-20-0000 20-03-20-0000 20-03-20-0000 20-03-20-0000 20-03-20-0000 | 4232 S COTTAGE GROVE AVE 4553 S EVANS AVE 3753 S ELLIS AVE 610 E BOWEN AVE 415 S FINANCIAL PL 914 E 38TH ST 614 E 42ND ST 12 W VAN BUREN ST 3941 S ELLIS AVE 4331 S COTTAGE GROVE AVE 4331 S COTTAGE GROVE AVE 736 E 44TH ST 4462 S BERKELEY AVE 744 E 44TH ST 724 E 42ND ST 3723 S ELLIS AVE 3755 S ELLIS AVE 3755 S ELLIS AVE 4734 S INGLESIDE AVE 4734 S INGLESIDE AVE 4734 S INGLESIDE AVE 4734 S INGLESIDE AVE 4735 S COTTAGE GROVE AVE 4615 S ST LAWENCE AVE 4615 S T LAWENCE AVE 4329 S LANGLEY AVE 4329 S LANGLEY AVE 4329 S LANGLEY AVE 4325 S LANGLEY AVE 6556 S COTTAGE GROVE AVE 5565 S COTTAGE GROVE AVE 710 E 43RD ST | Owned by City | | C1-3 RT-4 DC-16 RT-4 DX-16 RM-5 B1-1 DX-16 RM-5 B1-1 RT-4 RT-4 RT-4 RT-4 RT-4 RT-5 RM-5 RM-5 RM-5 RM-5 RM-5 RM-5 RM-5 RM | 4 GRAND BOULEVARD 4 GRAND BOULEVARD 4 GRAND BOULEVARD 4 OAKLAND 4 GRAND BOULEVARD 4 OAKLAND 6 GRAND BOULEVARD 6 GRAND BOULEVARD 7 OAKLAND 7 OAKLAND 7 OAKLAND 7 OAKLAND 7 OAKLAND 8 OAKLAND 9 OAKLAND | Unverified Unverified Verified Verified Verified Verified Partially Verified Verified Unverified | 3/10/1978 - 2/11/1951 - 4/19/1976 - |
| 20-03-227-032-0000 20-03-420-037-0000 17-35-101-030-0000 17-16-241-026-0000 17-16-241-026-0000 17-16-241-026-0000 17-16-241-026-0000 17-16-235-022-0000 20-03-218-035-0000 20-02-103-006-0000 20-02-300-010-0000 20-03-300-010-0000 20-03-406-025-0000 20-03-219-035-0000 17-35-104-011-0000 17-35-101-011-010000 17-35-101-011-010000 17-35-101-011-010000 20-03-219-035-0000 20-11-101-011-0000 20-11-101-011-0000 20-03-425-017-0000 20-03-425-017-0000 20-03-425-017-0000 20-03-425-017-0000 20-03-425-017-0000 20-03-425-017-0000 20-03-425-017-0000 20-03-425-017-0000 20-03-425-017-0000 20-03-425-017-0000 20-03-425-017-0000 20-03-425-017-0000 20-03-425-017-0000 20-03-425-017-0000 20-03-425-017-0000 20-03-425-017-0000 20-03-425-017-0000 20-03-425-002-0000 20-03-426-003-0000 20-03-426-005-0000 20-03-426-005-0000 | 4232 S COTTAGE GROVE AVE 4553 S EVANS AVE 4553 S EVANS AVE 4553 S EVANS AVE 610 E BOWEN AVE 415 S FINANCIAL PL 914 E 38TH ST 614 E 42ND ST 12 W VAN BUREN ST 3941 S ELUS AVE 4331 S COTTAGE GROVE AVE 4331 S COTTAGE GROVE AVE 4381 S COTTAGE GROVE AVE 736 E 44TH ST 4462 S BERKELEY AVE 744 E 44TH ST 724 E 42ND ST 3723 S ELUIS AVE 3757 S ELUIS AVE 3756 S LAKE PARK AVE 4734 S INGLESIDE AVE 5031 S WOODLAWN AVE 4739 S COTTAGE GROVE AVE 4615 S ST LAWRENCE AVE 4615 S ST LAWRENCE AVE 4335 S LANGLEY AVE 4355 S COTTAGE GROVE AVE 4355 S COTTAGE GROVE AVE 4356 S COTTAGE GROVE AVE 4356 S COTTAGE GROVE AVE 4356 S COTTAGE GROVE AVE 510 E PERSHING RD 710 E 43RD ST 4556 S COTTAGE GROVE AVE 722 E PERSHING RD 643 E 46TH ST | Owned by City | | C1-3 RT-4 DC-16 RT-4 DC-16 RT-5 B1-1 POS-2 RT-4 RT-4 RT-4 RT-4 RT-4 RT-4 RT-5 RM-5 RM-5 RM-5 RM-5 RM-5 RM-5 RM-5 RM | 4 GRAND BOULEVARD 4 GRAND BOULEVARD 4 GRAND BOULEVARD 4 OAKLAND 4 GRAND BOULEVARD 4 LOOP 4 OAKLAND 4 GRAND BOULEVARD 4 LOOP 4 OAKLAND 4 GRAND BOULEVARD 4 OAKLAND 4 OAKLAND 4 OAKLAND 4 OAKLAND 6 OAKLAND 6 OAKLAND 7 OAKLAND 7 OAKLAND 8 OAKLAND 8 OAKLAND 9 OAKLAND | Unverified Unverified Verified Verified Verified Verified Partially Verified Verified Unverified | 3/10/1978 - 2/11/1951 - 4/19/1976 - 4/19/1976 |
| 20-03-227-032-0000 20-03-420-037-0000 17-35-101-030-0000 20-03-214-030-0000 17-16-241-026-0000 17-36-2034-0000 20-03-218-035-0000 17-16-235-022-0000 20-02-103-006-0000 20-02-300-010-0000 17-35-104-010-0000 20-03-406-023-0000 20-03-406-026-0000 20-03-201-035-0000 17-35-101-016-0000 17-35-101-016-0000 17-35-101-016-0000 17-35-101-016-0000 17-35-101-016-0000 20-03-219-05-0000 20-03-219-05-0000 20-03-205-0000 20-03-205-0000 20-03-205-0000 20-03-205-0000 20-03-205-0000 20-03-205-0000 20-03-205-0000 20-03-205-00000 20-03-205-00000 20-03-205-00000 20-03-205-000000 20-03-205-000000000000000000000000000000 | 4232 S COTTAGE GROVE AVE 4553 S EVANS AVE 3753 S ELLIS AVE 610 E BOWEN AVE 415 S FINANCIAL PL 914 E 38TH ST 614 E 42ND ST 12 W VAN BUREN ST 3941 S ELLIS AVE 4331 S COTTAGE GROVE AVE 3865 S LAKE PARK AVE 736 E 44TH ST 4462 S BERKELEY AVE 744 E 42TH ST 747 E 42TH ST 747 S ELLIS AVE 3757 S ELLIS AVE 3757 S ELLIS AVE 3757 S ELLIS AVE 4734 S INGLESIDE AVE 6031 S WOODLAWN AVE 4739 S COTTAGE GROVE AVE 4616 S CHAMPLAIN AVE 4335 S LANGLEY AVE 4335 S LANGLEY AVE 4335 S LANGLEY AVE 4335 S LANGLEY AVE 4319 E PERSHING RD 710 E 43RD ST 4556 S COTTAGE GROVE AVE 631 E PERSHING RD 710 E 43RD ST 4556 S COTTAGE GROVE AVE 623 E FERSHING RD 634 E 46TH ST 634 S E 43RD ST 839 E 43RD ST | Owned by City | | C1-3 RT-4 DC-16 RT-4 DC-16 RT-5 B1-1 POS-2 RT-4 RT-4 RT-4 RT-4 RT-4 RT-4 RT-4 RT-4 | 4 GRAND BOULEVARD 4 GRAND BOULEVARD 4 OAKLAND 4 GRAND BOULEVARD 4 OAKLAND 4 GRAND BOULEVARD 4 LOOP 4 OAKLAND 4 KENWOOD 4 OAKLAND 4 KENWOOD 4 GRAND BOULEVARD 4 KENWOOD 4 GRAND BOULEVARD 4 GRAND BOULEVARD 4 OAKLAND 4 OAKLAND 4 OAKLAND 4 OAKLAND 6 OAKLAND 6 OAKLAND 7 OAKLAND 7 OAKLAND 7 OAKLAND 7 OAKLAND 8 OAKLAND 8 OAKLAND 9 OAKLAND | Unverified Unverified Verified Verified Verified Partially Verified Verified Unverified Verified Verified Verified | 3/10/1978 - 2/11/1951 - 4/19/1976 - |
| 20-03-227-032-0000 20-03-227-032-0000 17-35-101-030-0000 17-16-241-026-0000 17-16-241-026-0000 17-16-241-026-0000 17-16-235-002-0000 20-03-218-035-0000 20-03-218-035-0000 20-02-103-006-0000 20-02-300-010-0000 20-03-010-0000 20-03-010-0000 20-03-006-023-0000 20-03-219-035-0000 20-03-219-035-0000 17-35-101-016-0000 17-35-101-016-0000 17-35-101-016-0000 17-35-101-016-0000 20-13-2127-0000 20-11-101-013-0000 20-11-101-013-0000 20-13-25-017-0000 20-13-425-017-0000 20-03-425-017-0000 20-03-425-017-0000 20-03-425-017-0000 20-03-425-017-0000 20-03-226-022-0000 20-03-226-022-0000 20-03-226-022-0000 20-03-226-005-0000 20-03-226-005-0000 20-03-226-005-0000 20-03-226-005-0000 20-03-226-005-0000 20-03-226-005-0000 20-03-025-0000 20-03-025-0000 20-03-025-0000 20-03-025-0000 | 4232 S COTTAGE GROVE AVE 4553 S EVANS AVE 3753 S ELUS AVE 610 E BOWEN AVE 415 S FINANCIAL PL 914 E 38TH ST 614 E 42ND ST 12 W VAN BUREN ST 3941 S ELUS AVE 4331 S COTTAGE GROVE AVE 4331 S COTTAGE GROVE AVE 736 E 44TH ST 744E 24 TH ST 744E 24 TH ST 742 E 42ND ST 7723 S ELUS AVE 3755 S ELUS AVE 3755 S ELUS AVE 3756 S LAKE PARK AVE 4734 S INGLESIDE AVE 6135 S T LAWENCE AVE 4734 S INGLESIDE AVE 6135 S T LAWRENCE AVE 4615 S T LAWRENCE AVE 4329 S LANGLEY AVE 4335 S LANGLEY AVE 4356 S COTTAGE GROVE AVE 4516 S C HAMPLAIN AVE 4329 S LANGLEY AVE 4526 S COTTAGE GROVE AVE 4536 S COTTAGE GROVE AVE 4556 S COTTAGE GROVE AVE 4556 S COTTAGE GROVE AVE 4556 S COTTAGE GROVE AVE 752 E PERSHING RD 710 E 43RD ST 4556 S COTTAGE GROVE AVE 752 E PERSHING RD 643 E 43RD ST 18 W VAN BUREN ST | Owned by City | | C1-3 RT-4 DC-16 RT-4 DX-16 RM-5 B1-1 DX-16 RM-5 B1-1 RT-4 RT-4 RT-4 RT-4 RT-4 RT-5 RM-5 RM-5 RM-5 RM-5 RM-5 RM-5 RM-5 RM | 4 GRAND BOULEVARD 4 GRAND BOULEVARD 4 GRAND BOULEVARD 4 OAKLAND 4 GRAND BOULEVARD 4 OAKLAND 6 GRAND BOULEVARD 4 OAKLAND 6 GRAND BOULEVARD 6 OAKLAND 7 OAKLAND 7 OAKLAND 7 OAKLAND 7 OAKLAND 7 OAKLAND 8 OAKLAND 8 OAKLAND 9 OAKLAND | Unverified Unverified Verified Verified Verified Verified Partially Verified Verified Unverified Verified Verified Verified Verified Verified Verified Verified Verified | 3/10/1978 - 2/11/1951 - 4/19/1976 - 4/19/1976 |
| 20-03-227-032-0000 20-03-420-037-0000 17-35-101-030-0000 17-16-241-026-0000 17-16-241-026-0000 17-16-241-026-0000 17-16-241-026-0000 17-16-231-034-0000 20-03-218-035-0000 20-02-103-006-0000 20-02-300-010-0000 20-02-300-010-0000 20-03-218-035-0000 20-03-218-035-0000 20-03-219-035-0000 17-35-101-011-01000 20-31-010-010-0000 17-35-101-011-01000 20-31-010-010-0000 20-31-010-010-0000 20-31-010-010-0000 20-31-010-010-0000 20-31-010-010-0000 20-31-010-010-0000 20-31-010-010-0000 20-31-010-010-0000 20-31-010-010-0000 20-31-010-010-0000 20-03-425-010-0000 20-03-425-010-0000 20-03-425-010-0000 20-03-425-010-0000 20-03-425-00000 20-03-22-000-0000 20-03-22-000-0000 20-03-22-000-0000 20-03-22-000-0000 20-03-22-000-0000 20-03-22-000-0000 20-03-22-000-0000 20-03-230-025-0000 21-35-104-024-0000 | 4232 S COTTAGE GROVE AVE 4553 S EVANS AVE 4553 S EVANS AVE 510 E BOWEN AVE 610 E BOWEN AVE 415 S FINANCIAL PL 914 E 38TH ST 614 E 42ND ST 12 W VAN BUREN ST 3941 S ELUS AVE 4331 S COTTAGE GROVE AVE 4331 S COTTAGE GROVE AVE 4331 S COTTAGE GROVE AVE 736 E 44TH ST 744 E 44TH ST 742 E 42ND ST 3723 S ELUIS AVE 3757 S ELUIS AVE 3756 S LAKE PARK AVE 4734 S INGLESIDE AVE 5031 S WOODLAWN AVE 4739 S COTTAGE GROVE AVE 4615 S ST LAWRENCE AVE 4616 S CHAMPLAIN AVE 4339 S LANGLEY AVE 4335 S LANGLEY AVE 4336 S COTTAGE GROVE AVE 4325 E LERSHING RD 710 E 43RD ST 4556 S COTTAGE GROVE AVE 722 E PERSHING RD 643 E 46TH ST 839 E 43RD ST 18 W VAN BUREN ST 900 E OAKWOOD BLVD | Owned by City | | C1-3 RT-4 DC-16 RT-4 DC-16 RT-5 B1-1 POS-2 RT-4 RT-4 RT-4 RT-4 RT-4 RT-4 RT-5 RM-5 RM-5 RM-5 RT-4 RT-4 RT-4 RM-5 RM-5 RT-4 RT-4 RT-4 RM-5 RT-4 RT-4 RM-5 RT-4 RT-4 RT-4 RT-4 RT-4 RT-4 RT-4 RM-5 RT-4 RT-4 RT-4 RT-4 RT-4 RT-4 RT-4 RT-4 | 4 GRAND BOULEVARD 4 GRAND BOULEVARD 4 GRAND BOULEVARD 4 OAKLAND 4 GRAND BOULEVARD 4 LOOP 4 OAKLAND 4 GRAND BOULEVARD 4 GRAND BOULEVARD 4 LOOP 4 OAKLAND 4 CARAND BOULEVARD 4 GRAND BOULEVARD 4 GRAND BOULEVARD 4 GRAND BOULEVARD 4 GRAND BOULEVARD 4 OAKLAND 4 OAKLAND 4 OAKLAND 4 OAKLAND 4 OAKLAND 4 CARAND BOULEVARD 5 OAKLAND 6 OAKLAND 6 OAKLAND 7 OAKLAND 7 OAKLAND 7 OAKLAND 7 OAKLAND 8 KENWOOD 9 CRAND BOULEVARD 9 OAKLAND 9 OAKLAND 9 CRAND BOULEVARD 9 CRAND BOULEV | Unverified Unverified Verified Verified Verified Verified Partially Verified Verified Unverified Verified Unverified | 3/10/1978 - 2/11/1951 - 4/19/1976 - 4/19/1976 |
| 20-03-227-032-0000 20-03-227-032-0000 17-35-101-030-0000 17-36-101-030-0000 17-36-241-026-0000 17-36-241-026-0000 17-36-235-022-0000 20-03-218-035-0000 20-03-218-035-0000 20-03-006-0000 20-03-006-0000 20-03-006-0000 20-03-006-0000 20-03-206-0000 20-03-219-035-0000 17-35-101-031-0000 17-35-101-031-0000 17-35-101-031-0000 17-35-101-031-0000 20-13-121-127-0000 20-13-06-0000 20-03-405-010-0000 20-13-201-050-0000 20-03-405-010-0000 20-03-405-010-0000 20-03-405-010-0000 20-03-201-055-0000 20-03-226-002-0000 20-03-226-002-0000 20-03-226-002-0000 20-03-226-0000 20-03-226-0000 20-03-226-0000 20-03-226-0000 20-03-26-0000 20-03-26-0000 20-03-26-0000 20-03-26-0000 21-6-235-008-0000 21-6-235-008-0000 21-6-235-008-0000 21-13-35-104-024-0000 20-03-01-03-01-0000 | 4232 S COTTAGE GROVE AVE 4553 S EVANS AVE 5353 S EVANS AVE 610 E BOWEN AVE 610 E BOWEN AVE 415 S FINANCIAL PL 914 E 38TH ST 614 E 42ND ST 12 W VAN BUREN ST 3941 S ELLIS AVE 4331 S COTTAGE GROVE AVE 3365 S LAKE PARK AVE 736 E 44TH ST 744 E 44TH ST 724 E 42ND ST 3723 S ELLIS AVE 3755 S LLIS AVE 3755 S LLIS AVE 3755 S LLIS AVE 3755 S LAKE PARK AVE 4734 S INGLESIDE AVE 5031 S WOODLAWN AVE 4739 S COTTAGE GROVE AVE 4615 S ST LAWENCE AVE 4329 S LANGLEY AVE 4329 S LANGLEY AVE 4329 S LANGLEY AVE 631 E PERSHING RD 710 E 43RD ST 4556 S COTTAGE GROVE AVE 651 E PERSHING RD 643 E 4GTH ST 856 S COTTAGE GROVE AVE 651 E PERSHING RD 643 E 4GTH ST 859 E 43RD ST 18 W VAN BUREN ST 900 E OAKWOOD BLVD 9970 S LAKEPARK AVE | Owned by City | | C1-3 RT-4 DC-16 RT-4 DX-16 RT-4 DX-16 B1-1 POS-2 RT-4 RT-4 RT-4 RT-4 RT-4 RT-4 RT-5 RT-5 RT-5 RT-5 RT-6 RT-7 RT-7 RT-7 RT-7 RT-1 RT-1 RT-1 RT-1 RT-1 RT-1 RT-1 RT-1 | 4 GRAND BOULEVARD 4 GRAND BOULEVARD 4 OAKLAND 4 GRAND BOULEVARD 4 OAKLAND 4 GRAND BOULEVARD 4 LOOP 4 OAKLAND 4 KENWOOD 4 OAKLAND 4 KENWOOD 4 GRAND BOULEVARD 4 KENWOOD 4 GRAND BOULEVARD 4 GRAND BOULEVARD 4 OAKLAND 4 OAKLAND 4 OAKLAND 6 OAKLAND 6 OAKLAND 7 OAKLAND 7 OAKLAND 7 OAKLAND 8 OAKLAND 9 OAKLAND | Unverified Unverified Verified Verified Verified Verified Partially Verified Verified Unverified | 3/10/1978 - 2/11/1951 - 4/19/1976 - 4/19/1976 |
| 20-03-227-032-0000 20-03-227-032-0000 17-35-101-030-0000 17-16-241-026-0000 17-16-241-026-0000 17-16-241-026-0000 17-16-235-022-0000 20-03-218-035-0000 20-02-103-006-0000 20-02-300-010-0000 20-02-300-010-0000 20-02-300-010-0000 20-03-306-023-0000 20-03-219-035-0000 17-35-104-011-031-0000 17-35-101-011-010000 17-35-101-011-0000 20-13-101-011-0000 20-13-21-011-010-0000 20-13-25-010-0000 20-13-25-010-0000 20-13-05-0000 20-03-425-017-0000 20-03-426-017-0000 20-03-226-022-0000 20-03-226-022-0000 20-03-226-022-0000 20-03-226-025-0000 20-03-226-025-0000 20-03-226-025-0000 20-03-226-025-0000 20-03-226-025-0000 20-03-25-0000 20-03-25-00000 20-03-25-0000 20-03-25-0000 20-03-25-00000 20-03-25-00000 20-03-25-00000 20-03-25-00000 20-03-25-00000 20-03-25-00000 20-03-25-00000 20-03-25-00000 20-03-210-035-00000 20-03-210-035-00000 20-03-210-035-00000 20-03-100-050-00000 20-03-100-00000 20-03-100-000000 20-03-100-000000000000000000000000000000 | 4232 S COTTAGE GROVE AVE 4553 S EVANS AVE 3753 S ELUS AVE 610 E BOWEN AVE 415 S FINANCIAL PL 914 E 38TH ST 614 E 42ND ST 12 W VAN BUREN ST 3941 S ELUS AVE 4331 S COTTAGE GROVE AVE 4331 S COTTAGE GROVE AVE 736 E 44TH ST 744E 24TH ST 744E 24TH ST 742 E 42ND ST 7723 E ELUS AVE 3755 S ELUS AVE 3755 S ELUS AVE 3755 S ELUS AVE 3756 S LAKE PARK AVE 4734 S INGLESIDE AVE 6135 S T LOUDOLAWN AVE 4739 S COTTAGE GROVE AVE 4615 S T LAWRENCE AVE 4335 S LANGLEY AVE 4335 LANGLEY AVE 4335 S LANGLEY AVE 4335 S LANGLEY AVE 4335 S LANGLEY AVE 4335 S LANGLEY AVE 4348 S DEREYL BUYD 4370 S LAKE PARK AVE 4449 S DEREXLE BUYD | Owned by City | | C1-3 RT-4 DC-16 RT-4 DX-16 RT-5 B1-1 DX-16 RT-5 B1-1 POS-2 RT-4 RT-4 RT-4 RT-4 RT-4 RT-4 RT-5 RM-5 RM-5 RM-5 RM-5 RM-5 RM-5 RM-5 RM | 4 GRAND BOULEVARD 4 GRAND BOULEVARD 4 OAKLAND 4 GRAND BOULEVARD 4 OAKLAND 6 GRAND BOULEVARD 4 OAKLAND 6 GRAND BOULEVARD 6 GRAND BOULEVARD 7 OAKLAND 7 OAKLAND 7 OAKLAND 7 OAKLAND 7 OAKLAND 8 OAKLAND 9 OAKLAND | Unverified Unverified Verified Verified Verified Verified Verified Verified Verified Verified Unverified | 3/10/1978 - 2/11/1951 - 4/19/1976 - 4/19/1976 |
| 20-03-227-032-0000 20-03-420-037-0000 17-35-101-030-0000 17-16-241-026-0000 17-16-241-026-0000 17-16-241-026-0000 17-16-235-022-0000 20-03-218-035-0000 20-03-208-010-0000 20-03-300-010-0000 20-03-300-010-0000 20-03-300-010-0000 20-03-218-035-0000 20-03-219-035-0000 20-03-219-035-0000 17-35-101-011-01000 20-03-219-035-0000 20-11-101-011-0000 20-11-101-011-0000 20-11-101-011-0000 20-03-425-017-0000 20-03-425-017-0000 20-03-425-017-0000 20-03-425-017-0000 20-03-425-017-0000 20-03-425-017-0000 20-03-425-017-0000 20-03-425-017-0000 20-03-425-017-0000 20-03-425-017-0000 20-03-26-025-0000 20-03-26-025-0000 20-03-26-035-0000 20-03-26-005-0000 20-03-26-005-0000 20-03-26-005-0000 20-03-26-005-0000 20-03-26-005-0000 20-03-26-005-0000 20-03-21-003-31-00000 20-03-21-008-0000 20-03-21-008-0000 20-03-21-008-0000 20-03-21-008-0000 20-03-21-008-0000 20-03-21-008-0000 | 4232 S COTTAGE GROVE AVE 4553 S EVANS AVE 4553 S EVANS AVE 510 E BOWEN AVE 610 E BOWEN AVE 415 S FINANCIAL PL 914 E 38TH ST 614 E 42ND ST 12 W VAN BUREN ST 3941 S ELUS AVE 4331 S COTTAGE GROVE AVE 4331 S COTTAGE GROVE AVE 4331 S COTTAGE GROVE AVE 736 E 44TH ST 4462 S BERKELEY AVE 744 E 44TH ST 724 E 42ND ST 3723 S ELUIS AVE 3757 S ELUIS AVE 3756 S LAKE PARK AVE 4734 S INGLESIDE AVE 5031 S WOODLAWN AVE 4739 S COTTAGE GROVE AVE 4615 S ST LAWRENCE AVE 4615 S ST LAWRENCE AVE 4335 S LANGLEY AVE 4336 S COTTAGE GROVE AVE 4336 S COTTAGE GROVE AVE 4336 S LANGLEY AVE 4338 S LANGLEY AVE 4349 S D REVEREL BLVD 622 E BOWEN AVE | Owned by City | | C1-3 RT-4 DC-16 RT-4 DC-16 RT-4 DX-16 RM-5 B1-1 POS-2 RT-4 RT-4 RT-4 RT-4 RM-5 RM-5 RM-5 RM-5 RM-5 RT-4 RT-4 RT-4 RT-4 RM-5 RM-5 RT-4 RT-4 RT-4 RT-4 RM-5 RM-5 RT-4 RT-4 RT-4 RT-4 RT-4 RT-4 RT-4 RT-5 RM-5 RT-4 RT-4 RT-4 RT-4 RT-4 RT-4 RT-4 RT-4 | 4 GRAND BOULEVARD 4 GRAND BOULEVARD 4 ORAND BOULEVARD 4 OAKLAND 4 GRAND BOULEVARD 4 LOOP 4 OAKLAND 4 GRAND BOULEVARD 4 ICOP 4 OAKLAND 4 KENWOOD 4 GRAND BOULEVARD 4 OAKLAND 4 OAKLAND 4 OAKLAND 4 OAKLAND 6 GRAND BOULEVARD 7 OAKLAND 8 OAKLAND 9 OAKLAND | Unverified Unverified Verified Verified Verified Verified Partially Verified Verified Unverified | 3/10/1978 - 2/11/1951 - 4/19/1976 - 4/19/1976 |
| 20-03-227-032-0000 20-03-227-032-0000 17-35-101-030-0000 17-16-241-026-0000 17-16-241-026-0000 17-16-241-026-0000 17-35-102-034-0000 20-03-218-035-0000 20-02-103-006-0000 20-02-103-006-0000 20-02-300-010-0000 20-03-406-023-0000 20-03-406-023-0000 20-03-219-035-0000 20-03-219-035-0000 17-35-101-016-0000 17-35-101-016-0000 17-35-101-010-0000 20-11-121-217-0000 20-11-121-217-0000 20-11-100-017-0000 20-03-425-002-0000 20-03-425-002-0000 20-03-226-0000 20-03-226-0000 20-03-226-0000 20-03-226-0000 20-03-226-00000 20-03-226-00000 20-03-226-00000 20-03-226-00000 20-03-226-00000 20-03-226-00000 20-03-226-00000 20-03-226-00000 20-03-226-00000 20-03-226-00000 20-03-226-00000 20-03-226-00000 20-03-226-00000 20-03-226-00000 20-03-226-00000 20-03-210-03-0000 20-03-210-03-0000 20-03-210-03-0000 20-03-210-03-0000 20-03-210-03-0000 20-03-210-03-0000 20-03-210-03-0000 20-03-210-03-0000 20-03-210-03-0000 20-03-210-03-0000 20-03-210-03-0000 20-03-210-03-0000 20-03-210-03-0000 20-03-210-03-0000 20-03-210-03-0000 20-03-210-03-0000 20-03-210-03-0000 20-03-210-03-0000 20-03-210-03-0000 | 4232 S COTTAGE GROVE AVE 4553 S EVANS AVE 5353 S EVANS AVE 610 E BOWEN AVE 610 E BOWEN AVE 415 S FINANCIAL PL 914 E 38TH ST 614 E 42ND ST 12 W VAN BUREN ST 3941 S ELLIS AVE 4331 S COTTAGE GROVE AVE 3365 S LAKE PARK AVE 736 E 44TH ST 744 E 44TH ST 744 E 44TH ST 742 E 42ND ST 7372 S ELLIS AVE 3755 S ELLIS AVE 3755 S ELLIS AVE 3755 S LAKE PARK AVE 4734 S INGLESIDE AVE 615 S ST LAWENDE AVE 6415 S ST LAWENCE AVE 6416 S CHAMPLAIN AVE 4329 S LANGLEY AVE 651 E PERSHING RD 710 E 43RD ST 710 E 43RD ST 18 W VAN BUREN ST 18 W VAN BUREN ST 18 W VAN BUREN ST 1900 E OAKWOOD BLVD 3970 S LAKE PARK AVE 4249 S OREKELEY AVE 4249 S OREKELEY AVE 4320 ST 18 W VAN BUREN ST 1900 E OAKWOOD BLVD 3970 S LAKE PARK AVE 4249 S OREKELE BUVD 622 E BOWEN AVE 4249 S OREKELE BUVD 622 E BOWEN AVE | Owned by City | | C1-3 RT-4 DC-16 RT-4 DX-16 RM-5 RT-4 DX-16 RM-5 B1-1 PDS-2 RT-4 RT-4 RT-4 RT-4 RT-4 RM-5 RM-5 RM-5 RM-5 RM-5 RM-5 RM-5 RM-5 | 4 GRAND BOULEVARD 4 GRAND BOULEVARD 4 OAKLAND 4 GRAND BOULEVARD 4 OAKLAND 4 GRAND BOULEVARD 4 LOOP 4 OAKLAND 4 KENWOOD 4 OAKLAND 4 KENWOOD 5 GRAND BOULEVARD 4 GRAND BOULEVARD 4 CARAND BOULEVARD 5 GRAND BOULEVARD 6 GRAND BOULEVARD 7 OAKLAND 7 OAKLAND 7 OAKLAND 8 OAKLAND 8 OAKLAND 9 OAKLAND 9 OAKLAND 9 OAKLAND 9 OAKLAND 1 OAKLAND 1 OAKLAND 1 GRAND BOULEVARD 2 GRAND BOULEVARD 3 GRAND BOULEVARD 4 GRAND BOULEVARD 4 OAKLAND 4 OAKLAND 4 OAKLAND 4 OAKLAND 4 OAKLAND 4 GRAND BOULEVARD 4 GRAND BOULEVARD 4 GRAND BOULEVARD 4 OAKLAND 4 OAKLAND 4 GRAND BOULEVARD | Unverified Unverified Verified Verified Verified Verified Partially Verified Verified Unverified | 3/10/1978 - 2/11/1951 - 4/19/1976 - 4/19/1976 |
| 20-03-227-032-0000 20-03-420-037-0000 17-35-101-030-0000 17-16-241-026-0000 17-16-241-026-0000 17-16-241-026-0000 17-16-235-022-0000 20-03-218-035-0000 20-03-208-010-0000 20-03-300-010-0000 20-03-300-010-0000 20-03-300-010-0000 20-03-218-035-0000 20-03-219-035-0000 20-03-219-035-0000 17-35-101-011-01000 20-03-219-035-0000 20-11-101-011-0000 20-11-101-011-0000 20-11-101-011-0000 20-03-425-017-0000 20-03-425-017-0000 20-03-425-017-0000 20-03-425-017-0000 20-03-425-017-0000 20-03-425-017-0000 20-03-425-017-0000 20-03-425-017-0000 20-03-425-017-0000 20-03-425-017-0000 20-03-26-025-0000 20-03-26-025-0000 20-03-26-035-0000 20-03-26-005-0000 20-03-26-005-0000 20-03-26-005-0000 20-03-26-005-0000 20-03-26-005-0000 20-03-26-005-0000 20-03-21-003-31-00000 20-03-21-008-0000 20-03-21-008-0000 20-03-21-008-0000 20-03-21-008-0000 20-03-21-008-0000 20-03-21-008-0000 | 4232 S COTTAGE GROVE AVE 4553 S EVANS AVE 4553 S EVANS AVE 510 E BOWEN AVE 610 E BOWEN AVE 415 S FINANCIAL PL 914 E 38TH ST 614 E 42ND ST 12 W VAN BUREN ST 3941 S ELUS AVE 4331 S COTTAGE GROVE AVE 4331 S COTTAGE GROVE AVE 4331 S COTTAGE GROVE AVE 736 E 44TH ST 4462 S BERKELEY AVE 744 E 44TH ST 724 E 42ND ST 3723 S ELUIS AVE 3757 S ELUIS AVE 3756 S LAKE PARK AVE 4734 S INGLESIDE AVE 5031 S WOODLAWN AVE 4739 S COTTAGE GROVE AVE 4615 S ST LAWRENCE AVE 4615 S ST LAWRENCE AVE 4335 S LANGLEY AVE 4336 S COTTAGE GROVE AVE 4336 S COTTAGE GROVE AVE 4336 S LANGLEY AVE 4338 S LANGLEY AVE 4349 S D REVEREL BLVD 622 E BOWEN AVE | Owned by City | | C1-3 RT-4 DC-16 RT-4 DC-16 RT-4 DX-16 RM-5 B1-1 POS-2 RT-4 RT-4 RT-4 RT-4 RM-5 RM-5 RM-5 RM-5 RM-5 RT-4 RT-4 RT-4 RT-4 RM-5 RM-5 RT-4 RT-4 RT-4 RT-4 RM-5 RM-5 RT-4 RT-4 RT-4 RT-4 RT-4 RT-4 RT-4 RT-5 RM-5 RT-4 RT-4 RT-4 RT-4 RT-4 RT-4 RT-4 RT-4 | 4 GRAND BOULEVARD 4 GRAND BOULEVARD 4 ORAND BOULEVARD 4 OAKLAND 4 GRAND BOULEVARD 4 LOOP 4 OAKLAND 4 GRAND BOULEVARD 4 ICOP 4 OAKLAND 4 KENWOOD 4 GRAND BOULEVARD 4 OAKLAND 4 OAKLAND 4 OAKLAND 4 OAKLAND 6 GRAND BOULEVARD 7 OAKLAND 8 OAKLAND 9 OAKLAND | Unverified Unverified Verified Verified Verified Verified Partially Verified Verified Unverified | 3/10/1978 - 2/11/1951 - 4/19/1976 - 4/19/1976 |

| 20-02-315-011-0000 | 4616 S DREXEL BLVD | Owned by City - | RM-5 | 4 KENWOOD | Unverified | - |
|--------------------------------------------------------------------------------------|--------------------------------------------------------------------------------------|-------------------------------------------------------|----------------------|-----------------------------------------------------|----------------------------------------|--------------|
| 20-02-102-009-0000 | 3977 S DREXEL BLVD | Owned by City - | B3-3 | 4 OAKLAND | Unverified | |
| 20-02-102-017-0000 | 836 E 40TH ST | Owned by City - | RM-5 | 4 OAKLAND | Unverified | |
| 20-02-307-021-0000 20-02-113-022-0000 | 4441 S ELLIS AVE 4143 S DREXEL BLVD | Owned by City - | RT-4 RM-5 | 4 KENWOOD 4 OAKLAND | Unverified Unverified | - |
| | | Owned by City - | | | | - |
| 17-35-101-014-0000 17-35-101-021-0000 | 3717 S ELLIS AVE 3735 S ELLIS AVE | Owned by City - Owned by City - | RM-5 RM-5 | 4 OAKLAND 4 OAKLAND | Unverified Unverified | |
| 20-03-223-024-0000 | 534 E 43RD ST | Owned by City - | RT-4 | 4 GRAND BOULEVARD | Unverified | _ |
| 17-35-101-024-0000 | 3818 S ELLIS AVE | Owned by City - | PD 840 | 4 OAKLAND | Unverified | _ |
| 17-35-101-073-0000 | 3764 S LAKE PARK AVE | Owned by City - | RM-5 | 4 OAKLAND | Unverified | _ |
| 20-11-216-063-0000 | 4800 S LAKE PARK AVE | Owned by City - | PD 61 | 4 KENWOOD | Unverified | |
| 20-10-226-048-0000 | 710 E 50TH PL | Owned by City - | RM-5 | 4 GRAND BOULEVARD | Unverified | |
| 20-11-100-016-0000 | 4735 S COTTAGE GROVE AVE | Owned by City - | RM-5 | 4 KENWOOD | Unverified | |
| 20-03-208-010-0000 | 743 E OAKWOOD BLVD | Owned by City - | RM-5 | 4 GRAND BOULEVARD | Unverified | |
| 17-16-235-029-0000 | 333 S PLYMOUTH CT | Owned by City Y | DX-16 | 4 LOOP | Partially Verified | |
| 20-02-120-006-0000 | 4245 S DREXEL BLVD | Owned by City - | RM-5 | 4 OAKLAND | Verified | 1/9/1987 - |
| 17-34-122-036-0000 | 3405 S GILES AVE | Owned by City - | RS-3 | 4 DOUGLAS | Verified | 11/18/1992 - |
| 20-02-106-040-0000 | 4043 S DREXEL BLVD | Owned by City - | RM-5 | 4 OAKLAND | Verified | 8/23/1977 - |
| 20-03-211-030-0000 | 4012 S COTTAGE GROVE AVE | Owned by City - | C1-3 | 4 GRAND BOULEVARD 4 LOOP | Verified | 12/27/1978 - |
| 17-15-308-021-0000 17-15-308-022-0000 | 1136 S WABASH AVE 1146 S WABASH AVE | Owned by City - Owned by City - | PD 1326 PD 1326 | 4 LOOP 4 LOOP | Unverified Unverified | - |
| 20-02-106-016-0000 | 853 E 40TH ST | Owned by City - | RM-5 | 4 OAKLAND | Verified | 5/20/1997 - |
| 20-02-103-041-0000 | 3928 S LAKE PARK AVE | Owned by City - | B3-3 | 4 OAKLAND | Unverified | |
| 17-35-103-002-0000 | 857 E PERSHING RD | Owned by City - | RM-5 | 4 OAKLAND | Unverified | _ |
| 20-03-214-027-0000 | 604 E BOWEN AVE | Owned by City - | RT-4 | 4 GRAND BOULEVARD | Unverified | |
| 20-03-225-022-0000 | 626 E 43RD ST | Owned by City - | RT-4 | 4 GRAND BOULEVARD | Unverified | |
| 17-35-104-007-0000 | 3859 S LAKE PARK AVE | Owned by City - | RM-5 | 4 OAKLAND | Unverified | |
| 17-35-104-008-0000 | 3861 S LAKE PARK AVE | Owned by City - | RM-5 | 4 OAKLAND | Unverified | |
| 20-02-102-011-0000 | 3981 S DREXEL BLVD | Owned by City - | B3-3 | 4 OAKLAND | Unverified | |
| 20-02-102-030-0000 | 3984 S ELLIS AVE | Owned by City - | RM-5 | 4 OAKLAND | Unverified | |
| 20-03-211-022-0000 | 753 E 40TH ST | Owned by City - | RM-5 | 4 GRAND BOULEVARD | Unverified | - |
| 20-03-211-023-0000 | 755 E 40TH ST | Owned by City - | RM-5 | 4 GRAND BOULEVARD | Unverified | - |
| 20-02-114-017-0000 | 1032 E 41ST ST | Owned by City - | RM-5 | 4 OAKLAND | Unverified | |
| 20-02-312-017-0000 | 4508 S ELLIS AVE | Owned by City - | RT-4 | 4 KENWOOD | Unverified | - |
| 20-02-312-042-0000 20-02-117-039-0000 | 4552 S ELLIS AVE 4156 S LAKE PARK AVE | Owned by City - Owned by City - | RT-4 RM-5 | 4 KENWOOD 4 OAKLAND | Unverified Unverified | - |
| 17-35-101-006-0000 | 3711 S ELLIS AVE | Owned by City - | RM-5 | 4 OAKLAND | Unverified | |
| 17-35-101-005-0000 | 3721 S ELLIS AVE | Owned by City - | RM-5 | 4 OAKLAND | Unverified | |
| 20-02-404-072-0000 | 4555 S LAKE PARK AVE | Owned by City - | RM-5 | 4 KENWOOD | Unverified | _ |
| 20-11-100-020-0000 | 4757 S COTTAGE GROVE AVE | Owned by City - | RM-5 | 4 KENWOOD | Unverified | _ |
| 20-10-217-028-0000 | 4914 S FORRESTVILLE AVE | Owned by City - | RM-5 | 4 GRAND BOULEVARD | Unverified | |
| 20-10-218-009-0000 | 4927 S FORRESTVILLE AVE | Owned by City - | RM-5 | 4 GRAND BOULEVARD | Unverified | |
| 20-10-218-011-0000 | 4939 S FORRESTVILLE AVE | Owned by City - | RM-5 | 4 GRAND BOULEVARD | Unverified | |
| 20-10-211-007-0000 | 4823 S ST LAWRENCE AVE | Owned by City - | RM-5 | 4 GRAND BOULEVARD | Unverified | |
| 20-10-214-033-0000 | 4836 S COTTAGE GROVE AVE | Owned by City - | C2-3 | 4 GRAND BOULEVARD | Unverified | |
| 20-03-201-066-0000 | 3920 S LANGLEY AVE | Owned by City - | B3-3 | 4 GRAND BOULEVARD | Unverified | |
| 17-27-306-079-0000 | 300 E 29TH ST | Owned by City Y | RT-4 | 4 DOUGLAS | Verified | 2/6/1917 - |
| 20-03-425-032-0000 | 4644 S CHAMPLAIN AVE | Owned by City - | B1-1 | 4 GRAND BOULEVARD | Unverified | - |
| 20-03-225-031-0000 | 4212 S LANGLEY AVE | Owned by City - | RT-4 | 4 GRAND BOULEVARD | Unverified | |
| 20-02-303-007-0000 | 4317 S BERKELEY AVE | Owned by City - | RT-4 | 4 KENWOOD | Partially Verified | 8/22/1977 - |
| 20-02-121-013-0000 | 1014 E 43RD ST | Owned by City - | B3-3 | 4 OAKLAND | Verified | 10/7/1997 - |
| 20-02-302-002-0000 20-02-313-064-0000 | 4309 S ELLIS AVE | Owned by City - Owned by City - | B3-3 RT-4 | 4 KENWOOD | Verified Verified | 9/26/1991 - |
| 20-02-313-064-0000 | 4515 S ELLIS AVE 817 E 40TH ST | | C1-3 | 4 KENWOOD 4 OAKLAND | Unverified | 5/12/1982 - |
| 20-02-105-012-0000 | 4010 S DREXEL BLVD | Owned by City - Owned by City - | RM-5 | 4 OAKLAND | Unverified | |
| 20-02-311-002-0000 | 4519 S COTTAGE GROVE AVE | Owned by City - | B1-5 | 4 KENWOOD | Unverified | |
| 20-03-214-031-0000 | 612 E BOWEN AVE | Owned by City - | RT-4 | 4 GRAND BOULEVARD | Unverified | |
| 20-03-224-051-0000 | 620 E 43RD ST | Owned by City - | RT-4 | 4 GRAND BOULEVARD | Unverified | _ |
| 20-02-400-011-0000 | 4337 S LAKE PARK AVE | Owned by City - | B3-3 | 4 KENWOOD | Unverified | _ |
| 20-02-305-002-0000 | 4421 S COTTAGE GROVE AVE | Owned by City - | B1-1 | 4 KENWOOD | Unverified | |
| 20-03-219-009-0000 | 4151 S LANGLEY AVE | Owned by City - | RT-4 | 4 GRAND BOULEVARD | Unverified | |
| 20-03-219-026-0000 | 708 E 42ND ST | Owned by City - | RT-4 | 4 GRAND BOULEVARD | Unverified | |
| 20-02-307-059-0000 | 4448 S BERKELEY AVE | Owned by City - | RT-4 | 4 KENWOOD | Verified | 9/25/1989 - |
| 20-02-113-020-0000 | 4135 S DREXEL BLVD | Owned by City - | RM-5 | 4 OAKLAND | Unverified | - |
| 17-34-410-032-0000 | 3622 S LAKE PARK AVE | Owned by City - | RM-5 | 4 OAKLAND | Unverified | - |
| 20-02-119-009-0000 | 817 E 42ND PL | Owned by City - | RM-5 | 4 OAKLAND | Unverified | - |
| 17-35-101-010-0000 20-03-402-036-0000 | 753 E 37TH ST 548 E 44TH ST | Owned by City - Owned by City - | RM-5 RT-4 | 4 OAKLAND 4 GRAND BOULEVARD | Unverified Verified | 1/13/1995 - |
| 20-03-223-027-0000 | 542 E 43RD ST | Owned by City - | RT-4 | 4 GRAND BOULEVARD | Unverified | 1/13/1393 |
| 20-10-203-006-0000 | 621 E 47TH ST | Owned by City - | B1-1 | 4 GRAND BOULEVARD | Unverified | - |
| 20-10-218-010-0000 | 4935 S FORRESTVILLE AVE | Owned by City - | RM-5 | 4 GRAND BOULEVARD | Unverified | _ |
| 20-10-230-007-0000 | 558 E 51ST ST | Owned by City - | PD 141 | 4 GRAND BOULEVARD | Unverified | |
| 20-11-100-015-0000 | 4727 S COTTAGE GROVE AVE | Owned by City - | B1-1 | 4 KENWOOD | Unverified | |
| 20-11-100-018-0000 | 4743 S COTTAGE GROVE AVE | Owned by City - | RM-5 | 4 KENWOOD | Unverified | |
| 20-03-210-055-0000 | 620 E 41ST ST | Owned by City - | RT-4 | 4 GRAND BOULEVARD | Unverified | |
| 20-02-311-014-0000 | 4516 S DREXEL BLVD | Owned by City - | RM-5 | 4 KENWOOD | Partially Verified | 5/16/2007 - |
| 17-35-104-023-0000 | 3903 S LAKE PARK AVE 4605 S CHAMPLAIN AVE | Owned by City - | RM-5 | 4 OAKLAND | , | - |
| 20-03-426-003-0000 20-03-426-025-0000 | 4620 S LANGLEY AVE | Owned by City - | RT-4 RT-4 | 4 GRAND BOULEVARD 4 GRAND BOULEVARD | Unverified Unverified | - |
| 20-03-420-023-0000 | 3927 S VINCENNES AVE | Owned by City - Owned by City - | RM-5 | 4 GRAND BOULEVARD | Unverified | |
| 20-03-420-016-0000 | 4547 S EVANS AVE | Owned by City - | RT-4 | 4 GRAND BOULEVARD | Unverified | _ |
| 20-03-425-014-0000 | 4608 S CHAMPLAIN AVE | Owned by City - | RT-4 | 4 GRAND BOULEVARD | Verified | 2/3/1975 - |
| 17-35-101-022-0000 | 3737 S ELLIS AVE | Owned by City - | RM-5 | 4 OAKLAND | Verified | 2/21/1997 - |
| 20-02-313-062-0000 | 4515 S ELLIS AVE | Owned by City - | RT-4 | 4 KENWOOD | Verified | 5/12/1982 - |
| 20-10-218-034-0000 | 4954 S ST LAWRENCE AVE | Owned by City - | RM-5 | 4 GRAND BOULEVARD | Verified | 10/27/1976 - |
| 20-03-426-006-0000 | 4609 S CHAMPLAIN AVE | Owned by City - | RT-4 | 4 GRAND BOULEVARD | Verified | 10/27/1981 - |
| 17-35-101-008-0000 | 749 E 37TH ST | Owned by City - | RM-5 | 4 OAKLAND | Verified | 8/6/2008 - |
| 20-02-106-015-0000 | 851 E 40TH ST | Owned by City - | RM-5 | 4 OAKLAND | Partially Verified | - |
| 20-02-103-030-0000 | 3962 S LAKE PARK AVE | Owned by City - | RM-5 | 4 OAKLAND | Unverified | - |
| 20-02-308-039-0000 | 4444 S GREENWOOD AVE | Owned by City - | RT-4 | 4 KENWOOD | Unverified | - |
| 20-02-307-067-0000 | 4466 S BERKELEY AVE 535 E 42ND PL | Owned by City - Owned by City - | RT-4 RT-4 | 4 KENWOOD 4 GRAND BOULEVARD | Unverified Unverified | - |
| 20-03-223-015-0000 20-02-117-017-0000 | 4155 S BERKELEY AVE | Owned by City - Owned by City - | RI-4 RM-5 | 4 OAKLAND | Unverified | - |
| 20-02-117-017-0000 | 4166 S LAKE PARK AVE | Owned by City - | RM-5 | 4 OAKLAND | Unverified | - |
| 20-02-303-028-0000 | 4308 S GREENWOOD AVE | Owned by City - | RM-5 | 4 KENWOOD | Unverified | _ |
| | 3709 S ELLIS AVE | Owned by City - | RM-5 | 4 OAKLAND | Unverified | _ |
| 17-35-101-005-0000 | | | RT-4 | 4 GRAND BOULEVARD | Unverified | |
| 20-03-223-035-0000 | 4246 S ST LAWRENCE AVE | Owned by City - | | T GIVIND DOOLL TIME | Onvermed | |
| | | Owned by City - | B1-1 | 4 GRAND BOULEVARD | Unverified | - |
| 20-03-223-035-0000 20-10-203-001-0000 20-10-203-003-0000 | 4246 S ST LAWRENCE AVE 601 E 47TH ST 609 E 47TH ST | Owned by City - Owned by City - | B1-1 B1-1 | 4 GRAND BOULEVARD 4 GRAND BOULEVARD | Unverified Unverified | |
| 20-03-223-035-0000 20-10-203-001-0000 20-10-203-003-0000 20-11-100-021-0000 | 4246 S ST LAWRENCE AVE 601 E 47TH ST 609 E 47TH ST 4759 S COTTAGE GROVE AVE | Owned by City - Owned by City - Owned by City - | B1-1 B1-1 RM-5 | 4 GRAND BOULEVARD 4 GRAND BOULEVARD 4 KENWOOD | Unverified Unverified Unverified | |
| 20-03-223-035-0000 20-10-203-001-0000 20-10-203-003-0000 | 4246 S ST LAWRENCE AVE 601 E 47TH ST 609 E 47TH ST | Owned by City - Owned by City - | B1-1 B1-1 | 4 GRAND BOULEVARD 4 GRAND BOULEVARD | Unverified Unverified | |

| 20-03-405-005-0000 | 4317 S LANGLEY AVE | Owned by City | - | RT-4 | 4 GRAND BOULEVARD | Unverified | - |
|------------------------------------------|-----------------------------------------------------|--------------------------------|---|--------------|--------------------------------|------------------------------------------|--------------|
| 20-03-426-035-0000 | 634 E 47TH ST | Owned by City | - | B1-1 | 4 GRAND BOULEVARD | Partially Verified | 5/18/1999 - |
| 20-03-427-028-0000 | 4636 S EVANS AVE | Owned by City | - | RT-4 | 4 GRAND BOULEVARD | Verified | 3/31/1999 - |
| 20-03-419-035-0000 | 658 E 46TH ST | Owned by City | - | RT-4 | 4 GRAND BOULEVARD | Unverified | - |
| 20-03-226-054-0000 | 700 E 43RD ST | Owned by City | - | RT-4 | 4 GRAND BOULEVARD | Unverified | - |
| 20-03-202-004-0000 | 714 E PERSHING RD | Owned by City | - | PD 840 | 4 OAKLAND | Partially Verified | - |
| 20-02-313-063-0000 | 4515 S ELLIS AVE | Owned by City | - | RT-4 | 4 KENWOOD | Verified | 5/12/1982 - |
| 17-35-104-004-0000 | 3835 S LAKE PARK AVE | Owned by City | - | RM-5 | 4 OAKLAND | Unverified | - |
| 17-35-104-005-0000 | 3839 S LAKE PARK AVE | Owned by City | - | RM-5 | 4 OAKLAND | Unverified | - |
| 20-02-106-014-0000 | 849 E 40TH ST | Owned by City | - | RM-5 | 4 OAKLAND | Verified | 11/23/1981 - |
| 20-03-224-035-0000 | 4210 S CHAMPLAIN AVE | Owned by City | - | RT-4 | 4 GRAND BOULEVARD | Unverified | - |
| 20-03-224-037-0000 | 4216 S CHAMPLAIN AVE | Owned by City | - | RT-4 | 4 GRAND BOULEVARD | Unverified | - |
| 20-02-300-009-0000 | 4325 S COTTAGE GROVE AVE | Owned by City | - | B1-1 | 4 KENWOOD | Unverified | - |
| 17-34-312-080-0000 | 3648 S DR MARTIN LUTHER KING JR DR | Owned by City | - | RM-5 | 4 DOUGLAS | Unverified | - |
| 20-03-218-030-0000 | 604 E 42ND ST | Owned by City | - | RT-4 | 4 GRAND BOULEVARD | Unverified | - |
| 20-03-406-024-0000 | 738 E 44TH ST | Owned by City | - | RT-4 | 4 GRAND BOULEVARD | Unverified | _ |
| 20-02-113-021-0000 | 4139 S DREXEL BLVD | Owned by City | - | RM-5 | 4 OAKLAND | Unverified | _ |
| 20-02-113-023-0000 | 4133 S DREXEL BLVD | Owned by City | - | RM-5 | 4 OAKLAND | Unverified | _ |
| 20-03-211-021-0000 | 751 E 40TH ST | Owned by City | _ | RM-5 | 4 GRAND BOULEVARD | Unverified | |
| 20-03-403-014-0000 | 4339 S ST LAWRENCE AVE | Owned by City | _ | RT-4 | 4 GRAND BOULEVARD | Verified | 6/30/1999 - |
| 17-35-101-004-0000 | 3707 S ELLIS AVE | Owned by City | _ | RM-5 | 4 OAKLAND | Unverified | - |
| 17-35-101-017-0000 | 3725 S ELLIS AVE | Owned by City | - | RM-5 | 4 OAKLAND | Unverified | _ |
| 20-03-223-030-0000 | 4236 S ST LAWRENCE AVE | Owned by City | - | RT-4 | 4 GRAND BOULEVARD | Unverified | _ |
| 17-35-101-025-0000 | 3743 S ELLIS AVE | Owned by City | - | RM-5 | 4 OAKLAND | Unverified | _ |
| 20-10-203-002-0000 | 607 E 47TH ST | Owned by City | _ | B1-1 | 4 GRAND BOULEVARD | Unverified | |
| 20-10-203-018-0000 | 4749 S ST LAWRENCE AVE | Owned by City | _ | RM-5 | 4 GRAND BOULEVARD | Unverified | _ |
| 20-10-218-001-0000 | 4903 S FORRESTVILLE AVE | Owned by City | _ | RM-5 | 4 GRAND BOULEVARD | Unverified | |
| 20-11-216-003-0000 | 4720 S LAKE PARK AVE | Owned by City | _ | PD 62 | 4 KENWOOD | Unverified | |
| 20-10-226-038-0000 | 730 E 50TH PL | Owned by City | - | RM-5 | 4 GRAND BOULEVARD | Unverified | _ |
| 20-10-212-001-0000 | 4801 S CHAMPLAIN AVE | Owned by City | _ | RM-5 | 4 GRAND BOULEVARD | Unverified | |
| 20-10-213-032-0000 | 4828 S EVANS AVE | Owned by City | _ | RM-5 | 4 GRAND BOULEVARD | Unverified | _ |
| 20-10-214-004-0000 | 4810 S COTTAGE GROVE AVE | Owned by City | _ | C2-3 | 4 GRAND BOULEVARD | Unverified | _ |
| 20-10-214-031-0000 | 4834 S COTTAGE GROVE AVE | Owned by City | _ | C2-3 | 4 GRAND BOULEVARD | Unverified | _ |
| 17-35-104-022-0000 | 914 E OAKWOOD BLVD | Owned by City | _ | B3-3 | 4 OAKLAND | Unverified | |
| 20-03-425-030-0000 | 610 E 47TH ST | Owned by City | _ | B1-1 | 4 GRAND BOULEVARD | Unverified | |
| 20-03-426-020-0000 | 4600 S LANGLEY AVE | Owned by City | _ | RT-4 | 4 GRAND BOULEVARD | Unverified | |
| 20-03-426-021-0000 | 4604 S LANGLEY AVE | Owned by City | - | RT-4 | 4 GRAND BOULEVARD | Unverified | |
| 20-03-225-040-0000 | 4238 S LANGLEY AVE | Owned by City | | RT-4 | 4 GRAND BOULEVARD | Verified | 7/21/1999 - |
| 20-03-226-015-0000 | 4243 S LANGLEY AVE | | - | RT-4 | 4 GRAND BOULEVARD | Unverified | 7/21/1333 - |
| 20-03-220-013-0000 | 4515 S ELLIS AVE | Owned by City Owned by City | - | RT-4 | 4 KENWOOD | Verified | 5/12/1982 - |
| | 22 W VAN BUREN ST | | - | | 4 LOOP | | 3/12/1302 - |
| 17-16-235-007-0000 | | Owned by City | - | DX-16 | | Unverified | - |
| 17-16-247-064-0000 | 544 S STATE ST | Owned by City | - | PD 908 | 4 LOOP | Unverified | - |
| 17-34-121-077-0000 | 3401 S PRAIRIE AVE | Owned by City | - | RT-4 | 4 DOUGLAS | Unverified | - |
| 20-03-225-002-0000 | 4209 S CHAMPLAIN AVE | Owned by City | - | POS-2 | 4 GRAND BOULEVARD | Unverified | - |
| 20-03-225-005-0000 | 4215 S CHAMPLAIN AVE | Owned by City | - | RT-4 | 4 GRAND BOULEVARD | Unverified | - |
| 20-02-307-018-0000 | 4435 S ELLIS AVE | Owned by City | - | RT-4 | 4 KENWOOD | Unverified | - |
| 20-02-113-027-0000 | 4149 S DREXEL BLVD | Owned by City | - | RM-5 | 4 OAKLAND | Unverified | - |
| 20-03-223-020-0000 | 524 E 43RD ST 4116 S LAKE PARK AVE | Owned by City | - | RT-4 RM-5 | 4 GRAND BOULEVARD | Unverified Unverified | - |
| 20-02-117-024-0000 | | Owned by City | - | | 4 OAKLAND | | - |
| 17-35-101-009-0000 17-35-101-023-0000 | 751 E 37TH ST 3739 S ELLIS AVE | Owned by City Owned by City | - | RM-5 RM-5 | 4 OAKLAND 4 OAKLAND | Unverified Unverified | - |
| | | | - | | | | - |
| 20-10-218-006-0000 | 4917 S FORRESTVILLE AVE | Owned by City | - | RM-5 | 4 GRAND BOULEVARD | Unverified | - |
| 20-11-216-002-0000 | 4710 S LAKE PARK AVE | Owned by City | - | PD 62 | 4 KENWOOD | Unverified | - |
| 20-11-100-019-0000 20-10-217-047-0000 | 4755 S COTTAGE GROVE AVE 4958 S FORRESTVILLE AVE | Owned by City | - | RM-5 RM-5 | 4 KENWOOD 4 GRAND BOULEVARD | Unverified | - |
| | | Owned by City | - | | | Partially Verified | - |
| 20-10-203-005-0000 | 615 E 47TH ST | Owned by City | - | B1-1 | 4 GRAND BOULEVARD | Unverified | - |
| 20-03-217-018-0000 | 541 E BOWEN AVE | Owned by City | - | RT-4 | 4 GRAND BOULEVARD | Partially Verified | - |
| 20-03-217-029-0000 | 4125 S VINCENNES AVE | Owned by City | - | RT-4 | 4 GRAND BOULEVARD | Unverified | |
| 20-03-420-017-0000 | 4549 S EVANS AVE | Owned by City | - | RT-4 | 4 GRAND BOULEVARD | Partially Verified | - |
| 20-10-203-007-0000 17-35-104-013-0000 | 4715 S ST LAWRENCE AVE 3903 S LAKE PARK AVE | Owned by City | - | RM-5 | 4 GRAND BOULEVARD | Partially Verified | - |
| | | Owned by City | - | RM-5 | 4 OAKLAND | Partially Verified | - |
| 20-11-216-005-0000 | 4740 S LAKE PARK AVE | Owned by City | - | RM-5 | 4 KENWOOD 4 GRAND BOULEVARD | Partially Verified Partially Verified | - |
| 20-03-219-008-0000 | 4149 S LANGLEY AVE 4945 S ST LAWRENCE AVE | Owned by City | - | RT-4 | 4 GRAND BOULEVARD | Partially Verified | - |
| 20-10-218-013-0000 20-03-202-015-0000 | 3925 S LANGLEY AVE | Owned by City | - | RM-5 RM-5 | 4 GRAND BOULEVARD | Partially Verified | - |
| | | Owned by City | - | | 4 GRAND BOULEVARD | , | - |
| 20-10-211-013-0000 20-03-224-015-0000 | 4835 S ST LAWRENCE AVE 4231 S ST LAWRENCE AVE | Owned by City Owned by City | - | RM-5 RT-4 | 4 GRAND BOULEVARD | Partially Verified Partially Verified | |
| 20-10-218-019-0000 | 4908 S ST LAWRENCE AVE | Owned by City | - | RM-5 | 4 GRAND BOULEVARD | Partially Verified | |
| 20-10-218-019-0000 | 1010 E 42ND PL | Owned by City | - | RM-5 | 4 OAKLAND | Partially Verified | |
| 20-03-223-034-0000 | 4244 S ST LAWRENCE AVE | Owned by City | - | RT-4 | 4 GRAND BOULEVARD | Partially Verified | |
| 20-03-223-034-0000 | 938 E 41ST ST | Owned by City | | B3-3 | 4 OAKLAND | Partially Verified | |
| 20-02-105-001-0000 | 4001 S COTTAGE GROVE AVE | Owned by City | _ | C1-3 | 4 OAKLAND | Partially Verified | _ |
| 20-10-203-012-0000 | 4729 S ST LAWRENCE AVE | Owned by City | _ | RM-5 | 4 GRAND BOULEVARD | Partially Verified | _ |
| 20-03-224-027-0000 | 613 E 42ND ST | Owned by City | _ | RT-4 | 4 GRAND BOULEVARD | Unverified | - |
| 20-03-405-008-0000 | 4323 S LANGLEY AVE | Owned by City | _ | RT-4 | 4 GRAND BOULEVARD | Partially Verified | _ |
| 20-03-223-033-0000 | 4242 S ST LAWRENCE AVE | Owned by City | _ | RT-4 | 4 GRAND BOULEVARD | Partially Verified | _ |
| 20-10-210-035-0000 | 4858 S ST LAWRENCE AVE | Owned by City | _ | RM-5 | 4 GRAND BOULEVARD | Unverified | _ |
| 20-10-210-033-0000 | 4324 S LANGLEY AVE | Owned by City | _ | RT-4 | 4 GRAND BOULEVARD | Partially Verified | - |
| 20-03-419-054-0000 | 4550 S EVANS AVE | Owned by City | _ | RT-4 | 4 GRAND BOULEVARD | Partially Verified | |
| 20-02-401-021-0000 | 4401 S OAKENWALD AVE | Owned by City | _ | RM-5 | 4 KENWOOD | Partially Verified | |
| 20-10-203-015-0000 | 4739 S ST LAWRENCE AVE | Owned by City | _ | RM-5 | 4 GRAND BOULEVARD | Partially Verified | |
| 20-03-425-028-0000 | 606 E 47TH ST | Owned by City | _ | B1-1 | 4 GRAND BOULEVARD | Unverified | _ |
| 17-35-103-005-0000 | 861 E PERSHING RD | Owned by City | _ | RM-5 | 4 OAKLAND | Partially Verified | _ |
| 20-02-106-038-0000 | 4062 S ELLIS AVE | Owned by City | _ | B3-3 | 4 OAKLAND | Partially Verified | _ |
| 20-03-405-007-0000 | 4321 S LANGLEY AVE | Owned by City | _ | RT-4 | 4 GRAND BOULEVARD | Partially Verified | _ |
| 20-10-217-029-0000 | 4918 S FORRESTVILLE AVE | Owned by City | | RM-5 | 4 GRAND BOULEVARD | Partially Verified | _ |
| 20-02-303-026-0000 | 4300 S GREENWOOD AVE | Owned by City | - | B3-3 | 4 KENWOOD | Partially Verified | - |
| 20-03-227-031-0000 | 4232 S COTTAGE GROVE AVE | Owned by City | - | C1-3 | 4 GRAND BOULEVARD | Partially Verified | - |
| 20-03-427-001-0000 | 4601 S LANGLEY AVE | Owned by City | - | RT-4 | 4 GRAND BOULEVARD | Partially Verified | - |
| 20-03-211-028-0000 | 4008 S COTTAGE GROVE AVE | Owned by City | - | C1-3 | 4 GRAND BOULEVARD | Partially Verified | - |
| 20-03-425-013-0000 | 4604 S CHAMPLAIN AVE | Owned by City | - | RT-4 | 4 GRAND BOULEVARD | Partially Verified | - |
| 20-02-113-024-0000 | 4137 S DREXEL BLVD | Owned by City | - | RM-5 | 4 OAKLAND | Partially Verified | _ |
| 20-03-426-041-0000 | 4601 S CHAMPLAIN AVE | Owned by City | - | RT-4 | 4 GRAND BOULEVARD | Partially Verified | _ |
| 17-34-410-026-0000 | 3608 S LAKE PARK AVE | Owned by City | - | RM-5 | 4 OAKLAND | Partially Verified | - |
| 20-10-211-012-0000 | 4831 S ST LAWRENCE AVE | Owned by City | - | RM-5 | 4 GRAND BOULEVARD | Partially Verified | - |
| 20-03-219-007-0000 | 4147 S LANGLEY AVE | Owned by City | - | RT-4 | 4 GRAND BOULEVARD | Partially Verified | _ |
| 17-35-103-003-0000 | 859 E PERSHING RD | Owned by City | - | RM-5 | 4 OAKLAND | Partially Verified | _ |
| 17-35-101-087-0000 | 3852 S LAKE PARK AVE | Owned by City | - | RM-5 | 4 OAKLAND | Partially Verified | _ |
| 20-03-425-026-0000 | 4645 S ST LAWRENCE AVE | Owned by City | - | B1-1 | 4 GRAND BOULEVARD | Partially Verified | _ |
| 20-03-405-009-0000 | 4327 S LANGLEY AVE | Owned by City | - | RT-4 | 4 GRAND BOULEVARD | Partially Verified | - |
| 20-03-217-033-0000 | 4143 S VINCENNES AVE | Owned by City | - | RT-4 | 4 GRAND BOULEVARD | Unverified | - |
| | | | | | | | |
| | | | | | | | |

| 20-03-405-017-0000 | | | | | | |
|-------------------------------------------------------------------------------------------------------------------------------------------------------------------------------------------------------------------------------------------------------------------------------------------------------------------------------------------------------------------------------------------------------------------------------------------------------------------------------------------------------------------------------------------------------------------------------------------------------------------------------------------------------------------------------------------------------------------------------------------------------------------------------------------------------------------------------------------------------------------------------------------------------------------------------------------------------------------------------------------------------------------------------------------------------------------------------------------------------------------------------------------------------------------------------------------------------------------------------------------------------------------------------------------------------------------------------------------------------------------------------------------------------------------------------------------------------------------------------------------------------------------------------------|----------------------------------------------------------------------------------------------------------------------------------------------------------------------------------------------------------------------------------------------------------------------------------------------------------------------------------------------------------------------------------------------------------------------------------------------------------------------------------------------------------------------------------------------------------------------------------------------------------------------------------------------------------------------------------------------------------------------------------------------------------------------------------------------------------------------------------------------------------------------------------------------------------------------------------------------------------------------------------------------------------------------------------------------------------------------------------------------------------------------------------------------------------------------------------------------------------------------------------|---------------------------------------------------------------------------------------------------------------------------------------------------------------------------------------------------------------------------------------------------------------------------------------------------------------------------------------------------------------------------------------------------------------------------------------------------------------------------------------------------------------------------------------------------------------------------------------------------------------------------------------------------------------------------------------------------------------------------------------------------------------------------------------------------------------------------------------------------------------------------------------------------------------------------------------------------------------------------------------------------------------------------------------------------------------------------------------------------------------------------------------------------------------------------------------------------------------------------------------------------------------------------------------------------------------------------|--------------------------------------------------------------------------------------------------------------------------------------------------------------------------------------------------------------------------------------------------------------------------------------------------------------------------------------------------------------------------------------------------------------------------------------------------------------------------------------------------------------------------------------------------------------------------------------------------------------------------------------------------------------------------------------------------------------------------------------------------------------------------------------------------------------------------------------------------------------------------------------------------------------------------------------------------------------------------------------------------------------------------------------------------------------------------------------------------------------------------------------------------------------------------------------------------------------------------------------------------------------------------------------------------------------------------------------------------------------------------------------------------------------------------------------------------------------------------------------------------------------------------------------------------------------------------------------------------------------------------------------------------------------------------------------------------------------------------------------------------------------------------------------------------------------------------------------------------------------------------------------------------------------------------------------------------------------------------------------------------------------------------------------------------------------------------------------------------------------------------------|-------------------------------------------------------------------------------------------------------------------------------------------------------------------------------------------------------------------------------------------------------------------------------------------------------------------------------------------------------------------------------------------------------------------------------------------------------------------------------------------------------------------------------------------------------------------------------------------------------------------------------------------------------------------------------------------------------------------------------------------------------------------------------------------------------------------------------------------------------------------------------------------------------------------------------------------------------------------------------------------------------------------------------------------------------------------------------------------------------------------------------------------------------------------------------------------------------------------------------------------------------------------------------------------------------------------------------------------------------------------------------------------------------------------------------------------------------------------------------------------------------------------------------------------------------------------------------------------------------------------------------------------------------------------------------------------------------------------------------------------------------------------------------------------------------------------------------------------------------------------------------------------------------------------------------------------------------------------------------------------------------------------------------------------------------------------------------------------------------------------------------|--------------------------------------------------------------------------------------------------------------------------------------------------------------------------------------------------------------------------------------------------------------------------------------------------------------------------------------------------------------------------------------------------------------------------------------------------------------------------------------------------------------------------------------------------------------------------------------------------------------------------------------------------------------------------------------------------------------------------------------------------------------------------------------------------------------------------------------------------------------------------------------------------------------------------------------------------------------------------------------------------------------------------------------------------------------------------------------------------------------------------------------------------------------------------------------------------------------------------------------------------------------------------------------------------------------------------------------------------------------------------------------------------------------------------------------------------------------------------------------------------------------------------------------------------------------------------------------------------------------------------------------------------------------------------------------------------------------------------------------------------------------------------------------------------------------------------------------------------------------------------------------------------------------------------------------------------------------------------------------------------------------------------------------------------------------------------------------------------------------------------------|-------------------------------------------------------------------------------------------------------|
| | 4343 S LANGLEY AVE | Owned by City | - RT-4 | 4 GRAND BOULEVARD | Partially Verified - | - |
| 20-03-425-008-0000 | 4633 S ST LAWRENCE AVE | , , | - RM-5 | 4 GRAND BOULEVARD | Partially Verified - | - |
| 20-02-103-032-0000 | 3974 S LAKE PARK AVE | , , | - RM-5 | 4 OAKLAND | Partially Verified - | - |
| 20-03-223-038-0000 | 4256 S ST LAWRENCE AVE | | - RT-4 | 4 GRAND BOULEVARD | Partially Verified - | - |
| 20-02-107-040-0000 | 4080 S LAKE PARK AVE | Owned by City | - RM-5 - RT-4 | 4 OAKLAND | Partially Verified - | - |
| 20-03-215-021-0000 20-02-311-006-0000 | 741 E 41ST ST 4543 S COTTAGE GROVE AVE | Owned by City Owned by City | - R1-4 | 4 GRAND BOULEVARD 4 KENWOOD | Partially Verified - Partially Verified - | - |
| 20-03-217-032-0000 | 4141 S VINCENNES AVE | | - RT-4 | 4 GRAND BOULEVARD | Unverified - | - |
| 20-10-204-003-0000 | 647 E 47TH ST | Owned by City | - B1-1 | 4 GRAND BOULEVARD | Partially Verified - | = |
| 20-11-216-001-0000 | 4700 S LAKE PARK AVE | | - PD 62 | 4 KENWOOD | Partially Verified - | - |
| 20-03-217-031-0000 | 4139 S VINCENNES AVE | Owned by City | - RT-4 | 4 GRAND BOULEVARD | Unverified - | - |
| 20-10-231-001-0000 | 601 E 50TH PL | Owned by City | - RM-5 | 4 GRAND BOULEVARD | Partially Verified - | - |
| 20-03-219-006-0000 | 4145 S LANGLEY AVE | Owned by City | - RT-4 | 4 GRAND BOULEVARD | Partially Verified - | - |
| 20-10-204-031-0000 | 4720 S LANGLEY AVE | Owned by City | - RM-5 | 4 GRAND BOULEVARD | Unverified - | - |
| 20-03-215-020-0000 | 735 E 41ST ST | Owned by City Owned by City | - RT-4 - RT-4 | 4 GRAND BOULEVARD 4 GRAND BOULEVARD | Partially Verified - | - |
| 20-03-225-035-0000 20-02-119-013-0000 | 4222 S LANGLEY AVE 827 E 42ND PL | | - RM-5 | 4 OAKLAND | Partially Verified - Partially Verified - | - |
| 20-03-420-021-0000 | 714 E 46TH ST | Owned by City | - RT-4 | 4 GRAND BOULEVARD | Partially Verified - | _ |
| 20-03-420-010-0000 | 4531 S EVANS AVE | Owned by City | - RT-4 | 4 GRAND BOULEVARD | Partially Verified - | - |
| 20-03-405-015-0000 | 4339 S LANGLEY AVE | Owned by City | - RT-4 | 4 GRAND BOULEVARD | Partially Verified - | - |
| 20-02-103-005-0000 | 3938 S ELLIS AVE | Owned by City | - RM-5 | 4 OAKLAND | Partially Verified - | - |
| 17-34-410-030-0000 | 3612 S LAKE PARK AVE | Owned by City | - RM-5 | 4 OAKLAND | Unverified - | - |
| 20-02-304-043-0000 | 1130 E 44TH ST | Owned by City | - RM-5 | 4 KENWOOD | Partially Verified - | - |
| 20-10-210-025-0000 | 4822 S ST LAWRENCE AVE | , , | - RM-5 | 4 GRAND BOULEVARD | Partially Verified - | - |
| 20-10-217-030-0000 17-35-104-025-0000 | 4930 S FORRESTVILLE AVE 3821 S LAKE PARK AVE | Owned by City Owned by City | - RM-5 | 4 GRAND BOULEVARD 4 OAKLAND | Partially Verified - Unverified - | - |
| 20-03-219-003-0000 | 4139 S LANGLEY AVE | Owned by City | - RT-4 | 4 GRAND BOULEVARD | Partially Verified - | - |
| 20-03-224-034-0000 | 627 E 42ND ST | Owned by City | - RT-4 | 4 GRAND BOULEVARD | Unverified - | _ |
| 17-35-101-083-0000 | 3844 S LAKE PARK AVE | | - RM-5 | 4 OAKLAND | Partially Verified - | - |
| 20-03-215-022-0000 | 743 E 41ST ST | Owned by City | - RT-4 | 4 GRAND BOULEVARD | Partially Verified - | - |
| 20-03-223-001-0000 | 4235 S VINCENNES AVE | Owned by City | - RM-5 | 4 GRAND BOULEVARD | Partially Verified - | - |
| 20-03-425-029-0000 | 608 E 47TH ST | Owned by City | - B1-1 | 4 GRAND BOULEVARD | Partially Verified - | - |
| 20-02-116-009-0000 | 1008 E 42ND PL | Owned by City | - RM-5 | 4 OAKLAND | Partially Verified - | - |
| 20-03-224-013-0000 | 4225 S ST LAWRENCE AVE | Owned by City | - RT-4 | 4 GRAND BOULEVARD | Partially Verified - | - |
| 20-02-404-061-0000 | 4546 S OAKENWALD AVE | Owned by City | - RM-5 | 4 KENWOOD | Partially Verified - | - |
| 17-35-103-009-0000 | 3916 S LAKE PARK AVE | | - B3-3 | 4 OAKLAND | Partially Verified - | - |
| 20-02-311-003-0000 | 4525 S COTTAGE GROVE AVE | | - B1-5 | 4 KENWOOD | Partially Verified - | - |
| 20-03-425-010-0000 | 4637 S ST LAWRENCE AVE | Owned by City | - RM-5 | 4 GRAND BOULEVARD | Partially Verified - | - |
| 17-35-104-026-0000 | 3823 S LAKE PARK AVE | Owned by City | - RM-5 | 4 OAKLAND | Unverified - | - |
| 20-03-405-016-0000 | 4341 S LANGLEY AVE 4235 S ST LAWRENCE AVE | Owned by City | - RT-4 - RT-4 | 4 GRAND BOULEVARD | Partially Verified - | - |
| 20-03-224-017-0000 20-03-223-028-0000 | 4235 5 51 LAWRENCE AVE 544 E 43RD ST | | - RT-4 | 4 GRAND BOULEVARD 4 GRAND BOULEVARD | Unverified - Partially Verified - | - |
| 20-10-211-003-0000 | 4811 S ST LAWRENCE AVE | Owned by City | - RM-5 | 4 GRAND BOULEVARD | Partially Verified - | - |
| 20-03-428-027-0000 | 732 E 47TH ST | | - B1-1 | 4 GRAND BOULEVARD | Partially Verified - | _ |
| 20-10-206-011-0000 | 4733 S EVANS AVE | | - PD 109 | | Partially Verified - | _ |
| 20-02-106-028-0000 | 4018 S ELLIS AVE | Owned by City | - RM-5 | 4 OAKLAND | Partially Verified - | - |
| 20-10-210-031-0000 | 4840 S ST LAWRENCE AVE | Owned by City | - RM-5 | 4 GRAND BOULEVARD | Partially Verified - | - |
| 20-03-217-030-0000 | 4137 S VINCENNES AVE | Owned by City | - RT-4 | 4 GRAND BOULEVARD | Unverified - | - |
| 20-02-105-003-0000 | 4015 S COTTAGE GROVE AVE | Owned by City | - C1-3 | 4 OAKLAND | Partially Verified - | - |
| 20-03-224-026-0000 | 611 E 42ND ST | Owned by city | - RT-4 | 4 GRAND BOULEVARD | Unverified - | - |
| 20-03-420-015-0000 | 4543 S EVANS AVE | Owned by City | - RT-4 | 4 GRAND BOULEVARD | Partially Verified - | - |
| 20-03-420-032-0000 | 4544 S COTTAGE GROVE AVE | Owned by city | - B1-1 | 4 GRAND BOULEVARD | Partially Verified - | - |
| 20-02-404-107-0000 | 4435 S LAKE PARK AVE | | - RM-5 | 4 KENWOOD | Partially Verified - | - |
| 20-03-208-004-0000 25-15-321-043-0000 | 709 E OAKWOOD BLVD 1029 S WABASH AVE | Owned by City Owned by City | RM-5 DX-12 | 4 GRAND BOULEVARD 4 LOOP | Partially Verified - Unverified - | - |
| 23-13-321-043-0000 | 3766 S LAKE PARK AVE | | - RM-5 | 4 OAKLAND | Unverified - | - |
| 17-35-101-074-0000 | | | | T OAKLAND | | |
| 17-35-101-074-0000 17-35-103-013-0000 | | | | 4 OAKLAND | Partially Verified - | - |
| 17-35-101-074-0000 17-35-103-013-0000 20-03-419-037-0000 | 868 E OAKWOOD BLVD | Owned by City | - RM-5 | 4 OAKLAND 4 GRAND BOULEVARD | Partially Verified - Partially Verified - | - |
| 17-35-103-013-0000 | | | - RM-5 | | Partially Verified - Partially Verified - Partially Verified - | - |
| 17-35-103-013-0000 20-03-419-037-0000 | 868 E OAKWOOD BLVD 664 E 46TH ST | Owned by City Owned by City Owned by City | - RM-5 - RT-4 | 4 GRAND BOULEVARD | Partially Verified - | - - - |
| 17-35-103-013-0000 20-03-419-037-0000 20-03-201-062-0000 | 868 E OAKWOOD BLVD 664 E 46TH ST 3923 S VINCENNES AVE 709 E BOWEN AVE 2301 S DR MARTIN LUTHER KING JR DR | Owned by City Owned by City Owned by City Owned by City Owned by City | - RM-5 - RT-4 - RM-5 - RT-4 - PD 33: | 4 GRAND BOULEVARD 4 GRAND BOULEVARD 4 GRAND BOULEVARD 4 NEAR SOUTH SIDE | Partially Verified - Partially Verified - Partially Verified - Partially Verified | - - - - 3/25/1983 - |
| 17-35-103-013-0000 20-03-419-037-0000 20-03-201-062-0000 20-03-219-014-0000 17-27-201-006-0000 20-02-113-025-0000 | 868 E OAKWOOD BLVD 664 E 46TH ST 3923 S VINCENNES AVE 709 E BOWEN AVE 2301 S DR MARTIN LUTHER KING JR DR 4141 S DREXEL BLVD | Owned by City Owned by City Owned by City Owned by City Owned by City Owned by City | - RM-5 - RT-4 - RM-5 - RT-4 - PD 33: | 4 GRAND BOULEVARD 4 GRAND BOULEVARD 4 GRAND BOULEVARD 4 NEAR SOUTH SIDE 4 OAKLAND | Partially Verified - Partially Verified - Partially Verified - Partially Verified Partially Verified - | 3/25/1983 - - |
| 17-35-103-013-0000 20-03-419-037-0000 20-03-201-062-0000 20-03-219-014-0000 17-27-201-006-0000 20-02-113-025-0000 17-35-101-075-0000 | 868 E OAKWOOD BLVD 664 E 46TH ST 3923 S VINCENNES AVE 709 E BOWEN AVE 2301 S DR MARTIN LUTHER KING JR DR 4141 S DREXEL BLVD 3800 S LAKE PARK AVE | Owned by City Owned by City Owned by City Owned by City Owned by City Owned by City Owned by City | - RM-5 - RT-4 - RM-5 - RT-4 - PD 33: - RM-5 - RM-5 | 4 GRAND BOULEVARD 4 GRAND BOULEVARD 4 GRAND BOULEVARD 4 NEAR SOUTH SIDE 4 OAKLAND 4 OAKLAND | Partially Verified - Partially Verified - Partially Verified - Partially Verified Partially Verified - Unverified - | 3/25/1983 - - - |
| 17-35-103-013-0000 20-03-419-037-0000 20-03-201-062-0000 20-03-219-014-0000 17-27-201-006-0000 20-02-113-025-0000 17-35-101-075-0000 20-03-427-038-0000 | 868 E OAKWOOD BLVD 664 E 46TH ST 3923 S VINCENNES AVE 709 E BOWEN AVE 2301 S DR MARTIN LUTHER KING JR DR 4141 S DREXEL BLVD 3800 S LAKE PARK AVE 4644 S EVANS AVE | Owned by City Owned by City | - RM-5 - RT-4 - RM-5 - RT-4 - PD 33: - RM-5 - RM-5 - RM-5 | 4 GRAND BOULEVARD 4 GRAND BOULEVARD 4 GRAND BOULEVARD 5 NEAR SOUTH SIDE 4 OAKLAND 4 OAKLAND 4 GRAND BOULEVARD | Partially Verified - Unverified - Partially Verified - | 3/25/1983 - - 3 - - - |
| 17-35-103-013-0000 20-03-419-037-0000 20-03-201-062-0000 20-03-219-014-0000 17-27-201-006-0000 20-02-113-025-0000 17-35-101-075-0000 20-03-427-038-0000 20-03-427-038-0000 | 868 E OAKWOOD BLVD 664 E 46TH ST 3923 S VINCENNES AVE 709 E BOWEN AVE 2301 S DR MARTIN LUTHER KING JR DR 4141 S DREXEL BLVD 3800 S LAKE PARK AVE 4644 S EVANS AVE 706 E 42ND ST | Owned by City | - RM-5 - RT-4 - RM-5 - RT-4 - PD 33: - RM-5 - RM-5 - RM-5 - RM-5 - RM-7 - RM-7 | 4 GRAND BOULEVARD 4 GRAND BOULEVARD 4 GRAND BOULEVARD 4 NEAR SOUTH SIDE 4 OAKLAND 4 OAKLAND 4 GRAND BOULEVARD 4 GRAND BOULEVARD 4 GRAND BOULEVARD | Partially Verified - Unverified - Partially Verified - Unverified - | 3/25/1983 - - - - - |
| 17-35-103-013-0000 20-03-419-037-0000 20-03-201-062-0000 20-03-219-014-0000 17-27-201-006-0000 20-03-219-013-0000 20-03-427-038-0000 20-03-219-025-0000 17-34-410-008-0000 | 868 E OAKWOOD BLVD 664 E 46TH ST 3923 S VINCENNES AVE 709 E BOWEN AVE 2301 S DR MARTIN LUTHER KING JR DR 4141 S DREKEL BLVD 3800 S LAKE PARK AVE 4644 S EVANS AVE 706 E 42ND ST 3615 S ELIUS AVE | Owned by City Owned by City | - RM-5 - RT-4 - RM-5 - RT-4 - PD 33: - RM-5 | 4 GRAND BOULEVARD 4 GRAND BOULEVARD 4 GRAND BOULEVARD 5 HEAR SOUTH SIDE 5 OAKLAND 6 OAKLAND 6 GRAND BOULEVARD 6 GRAND BOULEVARD 7 OAKLAND 7 OAKLAND 7 OAKLAND | Partially Verified - Unverified - Partially Verified - Unverified - Partially Verified - Partially Verified - | 3/25/1983 - - - - - - - - |
| 17-35-103-013-0000 20-03-419-037-0000 20-03-210-062-0000 20-03-219-014-0000 17-27-201-006-0000 20-03-213-025-0000 17-35-101-075-0000 20-03-427-038-0000 20-03-219-025-0000 17-34-410-008-0000 20-03-404-041-0000 | 868 E OAKWOOD BLVD 664 E 46TH ST 3923 S VINCENNES AVE 709 E BOWEN AVE 2301 S DR MARTIN LUTHER KING JR DR 4141 S DREXEL BLVD 3800 S LAKE PARK AVE 4644 S EVANS AVE 706 E 42ND ST 615 S ELLIS AVE 638 E 44TH ST | Owned by City Owned by City | - RM-5 - RT-4 - RM-5 - RT-4 - PD 33: - RM-5 - RM-5 - RM-5 - B3-3 - RT-4 - RM-5 | 4 GRAND BOULEVARD 4 GRAND BOULEVARD 4 GRAND BOULEVARD 4 NEAR SOUTH SIDE 4 OAKLAND 4 OAKLAND 4 GRAND BOULEVARD | Partially Verified - Unverified - Partially Verified - Partially Verified - Partially Verified - Partially Verified - | 3/25/1983 - - - - - - - - - |
| 17-35-103-013-0000 20-03-419-037-0000 20-03-201-062-0000 20-03-219-014-0000 17-27-201-006-0000 20-03-219-013-0000 20-03-427-038-0000 20-03-219-025-0000 17-34-410-008-0000 | 868 E OAKWOOD BLVD 664 E 46TH ST 3923 S VINCENNES AVE 709 E BOWEN AVE 2301 S DR MARTIN LUTHER KING JR DR 4141 S DREKEL BLVD 3800 S LAKE PARK AVE 4644 S EVANS AVE 706 E 42ND ST 3615 S ELIUS AVE | Owned by City Owned by City | - RM-5 - RT-4 - RM-5 - RT-4 - PD 33: - RM-5 | 4 GRAND BOULEVARD 4 GRAND BOULEVARD 4 GRAND BOULEVARD 4 NEAR SOUTH SIDE 4 OAKLAND 4 OAKLAND 4 GRAND BOULEVARD 4 GRAND BOULEVARD 4 OAKLAND 4 GRAND BOULEVARD 4 GRAND BOULEVARD 4 OAKLAND 4 GRAND BOULEVARD 4 OAKLAND 4 OAKLAND | Partially Verified - Unverified - Partially Verified - Unverified - Partially Verified - Partially Verified - | 3/25/1983 - - - - - - - - |
| 17-35-103-013-0000 20-03-210-62-0000 20-03-219-014-0000 17-27-201-006-0000 20-03-219-014-0000 17-35-101-075-0000 20-03-219-025-0000 17-34-410-008-0000 20-03-219-025-0000 17-34-410-007-0000 | 868 E OAKWOOD BLVD 664 E 46TH ST 3923 S VINCENNES AVE 709 E BOWEN AVE 2301 S DR MARTIN LUTHER KING JR DR 4141 S DREXEL BLVD 3800 S LAKE PARK AVE 4644 S EVANS AVE 706 E 42ND ST 3615 S ELLIS AVE 638 E 44TH ST 3613 S ELLIS AVE | Owned by City | - RM-5 - RT-4 - RM-5 - RT-4 - PD 33 - RM-5 - RM-5 - RM-5 - RM-5 - RT-4 - RM-5 - RM-5 | 4 GRAND BOULEVARD 4 GRAND BOULEVARD 4 GRAND BOULEVARD 4 NEAR SOUTH SIDE 4 OAKLAND 4 OAKLAND 4 GRAND BOULEVARD 4 GRAND BOULEVARD 4 OAKLAND 4 GRAND BOULEVARD 4 GRAND BOULEVARD 4 OAKLAND 4 GRAND BOULEVARD 4 OAKLAND 4 OAKLAND | Partially Verified - Partially Verified - Partially Verified - Partially Verified - Unverified - Partially Verified - Unverified - Partially Verified - | 3/25/1983 - - - - - - - - - - |
| 17-35-103-013-0000 20-03-419-037-0000 20-03-219-016-62-0000 20-03-219-014-0000 17-27-201-006-0000 20-03-103-0000 20-03-427-038-0000 20-03-427-038-0000 17-34-410-008-0000 20-03-404-041-0000 17-34-410-007-0000 17-34-410-007-0000 | 868 E OAKWOOD BLVD 664 E 46TH ST 3923 S VINCENNES AVE 709 E BOWEN AVE 2301 S DR MARTIN LUTHER KING JR DR 4141 S DREKEB BLVD 3800 S LAKE PARK AVE 4644 S EVANS AVE 706 E 42ND ST 3615 S ELLIS AVE 638 E 44TH ST 6313 S ELLIS AVE 2930 S ELLIS AVE | Owned by City | - RM-5 - RT-4 - RM-5 - RT-4 - PD 33 - RM-5 - RM-5 - RM-5 - RM-5 - RM-5 - RT-4 - RM-5 - RT-4 - RM-5 - PD 11: | 4 GRAND BOULEVARD 4 GRAND BOULEVARD 4 GRAND BOULEVARD 7 GRAND BOULEVARD 7 NEAR SOUTH SIDE 7 OAKLAND 7 OAKLAND 7 GRAND BOULEVARD 7 OAKLAND 7 GRAND BOULEVARD 7 GRAND BOULEVARD 7 OAKLAND 7 GRAND BOULEVARD 7 OAKLAND 7 OAKLAND | Partially Verified - Unverified - Partially Verified - Unverified - Partially Verified - Partially Verified - Partially Verified - Partially Verified - Unverified - Unverified - Unverified - | 3/25/1983 - - - - - - - - - - - - - |
| 17-35-103-013-0000 20-03-419-037-0000 20-03-219-016-62-0000 20-03-219-014-0000 17-27-201-006-0000 20-02-113-025-0000 17-35-101-075-0000 20-03-427-038-0000 20-03-427-038-0000 20-03-404-041-0000 17-34-410-008-0000 20-03-404-041-0000 17-27-409-067-0000 20-10-214-032-0000 20-10-217-004-0000 20-10-217-004-0000 | 868 E OAKWOOD BLVD 664 E 46TH ST 3923 S VINCENNES AVE 709 E BOWEN AVE 2301 S DR MARTIN LUTHER KING JR DR 4141 S DREKEB LIVD 3800 S LAKE PARK AVE 4644 S EVANS AVE 706 E 42ND ST 3615 S ELLIS AVE 638 E 44TH ST 3613 S ELLIS AVE 2930 S ELLIS AVE 4823 S EVANS AVE 4823 S EVANS AVE 4825 S VINCENNES AVE 4850 S ST LAWRENCE AVE | Owned by City | - RM-5 RT-4 PD 33: RM-5 RM-5 RM-5 RM-5 RM-5 RM-5 RM-5 RM-5 | 4 GRAND BOULEVARD 4 GRAND BOULEVARD 4 GRAND BOULEVARD 7 GRAND BOULEVARD 7 OAKLAND 7 OAKLAND 7 GRAND BOULEVARD 7 GRAND BOULEVARD 7 GRAND BOULEVARD 7 GRAND BOULEVARD 7 OAKLAND 7 GRAND BOULEVARD 7 OAKLAND 7 GRAND BOULEVARD 8 GRAND BOULEVARD 9 GRAND BOULEVARD 9 GRAND BOULEVARD 9 GRAND BOULEVARD 10 GRAND BOULEVARD 11 GRAND BOULEVARD 12 GRAND BOULEVARD 13 GRAND BOULEVARD 14 GRAND BOULEVARD 15 GRAND BOULEVARD | Partially Verified - Unverified - Partially Verified - Unverified - Unverified - | 3/25/1983 - - - - - - - - - - - - - |
| 17-35-103-013-0000 20-03-419-037-0000 20-03-219-016-02000 17-27-201-006-0000 17-27-201-006-0000 20-03-113-025-0000 17-35-101-075-0000 20-03-427-038-0000 20-03-427-038-0000 17-34-410-008-0000 20-03-404-041-0000 17-34-410-007-0000 17-27-409-067-0000 20-10-214-032-0000 20-03-217-004-0000 20-10-211-003-0000 20-10-211-005-0000 | 868 E OAKWOOD BLVD 664 E 46TH ST 3923 S VINCENNES AVE 709 E BOWEN AVE 2301 S DR MARTIN LUTHER KING JR DR 4141 S DREXEL BLVD 3800 S LAKE PARK AVE 4644 S EVANS AVE 706 E 42ND ST 3615 S ELLIS AVE 638 E 44TH ST 3613 S ELLIS AVE 4823 S EVANS AVE 4823 S S VINCENNES AVE 4850 S ST LAWRENCE AVE 4851 S ST LAWRENCE AVE | Owned by City | - RM-5 - RT-4 - PD 33: - RM-5 - PD 11: - RM-5 - POS-2 - RM-5 - RM-5 - PM-5 - RM-5 | 4 GRAND BOULEVARD 4 GRAND BOULEVARD 4 GRAND BOULEVARD 4 NEAR SOUTH SIDE 4 OAKLAND 4 OAKLAND 4 GRAND BOULEVARD 4 GRAND BOULEVARD 4 GRAND BOULEVARD 4 OAKLAND 6 GRAND BOULEVARD 4 OAKLAND 6 GRAND BOULEVARD 4 OAKLAND 6 GRAND BOULEVARD 4 GRAND BOULEVARD | Partially Verified - Unverified - Partially Verified - | 3/25/1983 - - - - - - - - - - - - - - - - |
| 17-35-103-013-0000 20-03-210-62-0000 20-03-219-014-0000 20-03-219-014-0000 17-27-201-006-0000 20-03-219-013-0000 20-03-219-03-0000 20-03-219-025-0000 17-34-410-008-0000 20-03-219-025-0000 17-34-410-007-0000 17-27-409-067-0000 20-10-214-032-0000 20-10-214-032-0000 20-10-213-006-0000 20-10-213-006-0000 | 868 E OAKWOOD BLVD 664 E 46TH ST 3923 S VINCENNES AVE 709 E BOWEN AVE 2301 S DR MARTIN LUTHER KING JR DR 4141 S DREXEL BLVD 3800 S LAKE PARK AVE 4644 S EVANS AVE 706 E 42ND ST 3615 S ELLIS AVE 638 E 44TH ST 3613 S ELLIS AVE 2930 S ELLIS AVE 4823 S EVANS AVE 4850 S ST LAWRENCE AVE 4850 S ST LAWRENCE AVE 4811 S LANGLEY AVE 4720 S EVANS AVE | Owned by City | RM-5 RT-4 RM-5 RT-4 PD 33 RM-5 RM-5 RM-5 RM-5 RM-5 RT-4 RM-5 RT-4 RM-5 RT-4 RM-5 RM-5 RM-5 RM-5 RM-5 RM-5 RM-5 | 4 GRAND BOULEVARD 4 GRAND BOULEVARD 4 GRAND BOULEVARD 4 NEAR SOUTH SIDE 4 OAKLAND 4 OAKLAND 4 GRAND BOULEVARD 4 GRAND BOULEVARD 4 OAKLAND 6 GRAND BOULEVARD 7 OAKLAND 8 OAKLAND 9 OAKLAND | Partially Verified - Unverified - Partially Verified - | 3/25/1983 - - - - - - - - - - - - - - - - - - - |
| 17-35-103-013-0000 20-03-419-037-0000 20-03-219-016-62-0000 20-03-219-014-0000 17-27-201-006-0000 20-02-113-025-0000 17-35-101-075-0000 20-03-219-025-0000 17-34-410-008-0000 20-03-404-041-0000 17-34-410-007-0000 17-27-409-067-0000 20-10-214-032-0000 20-10-214-032-0000 20-10-213-006-0000 20-10-213-006-0000 20-10-213-006-0000 20-10-213-005-0000 17-34-321-004-0000 | 868 E OAKWOOD BLVD 664 E 46TH ST 3923 S VINCENNES AVE 709 E BOWEN AVE 2301 S DR MARTIN LUTHER KING JR DR 4141 S DREKER BLVD 3800 S LAKE PARK AVE 4644 S EVANS AVE 706 E 42ND ST 3615 S ELLIS AVE 638 E 44TH ST 3613 S ELLIS AVE 2930 S ELLIS AVE 4823 S EVANS AVE 4823 S EVANS AVE 4825 S T LAWRENCE AVE 4811 S LANGLEY AVE 4811 S LANGLEY AVE 4720 S EVANS AVE 309 S STATE ST | Owned by City | - RM-5 - RT-4 - PD 33 - RM-5 - PD 11: - RM-5 - POS-2 - RM-5 | 4 GRAND BOULEVARD 4 GRAND BOULEVARD 4 GRAND BOULEVARD 5 GRAND BOULEVARD 4 NEAR SOUTH SIDE 4 OAKLAND 4 GRAND BOULEVARD 5 GRAND BOULEVARD 4 GRAND BOULEVARD 4 OAKLAND 5 GRAND BOULEVARD 5 GRAND BOULEVARD 6 GRAND BOULEVARD 6 GRAND BOULEVARD 6 GRAND BOULEVARD 6 GRAND BOULEVARD 7 GRAND BOULEVARD | Partially Verified - Unverified - Partially Verified - | 3/25/1983 - |
| 17-35-103-013-0000 20-03-219-010-62-0000 20-03-219-014-0000 20-03-219-014-0000 17-27-201-006-0000 20-03-219-013-025-0000 17-35-101-075-0000 20-03-219-025-0000 17-34-410-008-0000 20-03-219-0000 17-34-410-007-0000 17-34-410-007-0000 17-27-409-067-0000 20-10-213-005-0000 20-10-213-005-0000 20-10-213-006-0000 20-10-213-006-0000 20-10-213-006-0000 20-10-213-006-0000 20-10-235-021-0000 17-34-321-004-0000 20-02-30-30-27-0000 | 868 E OAKWOOD BLVD 664 E 46TH ST 3923 S VINCENNES AVE 709 E BOWEN AVE 2301 S DR MARTIN LUTHER KING JR DR 4141 S DREXEL BLVD 3800 S LAKE PARK AVE 4644 S EVANS AVE 706 E 42ND ST 3615 S ELLIS AVE 638 E 44TH ST 3613 S ELLIS AVE 2930 S ELLIS AVE 4823 S EVANS AVE 4153 S VINCENNES AVE 4850 S ST LAWRENCE AVE 4811 S LANGLEY AVE 4720 S EVANS AVE 4720 S EVANS AVE 4730 S EVANS AVE 399 S STATE ST 4304 S GREENWOOD AVE | Owned by City | - RM-5 - RT-4 - RM-5 - RT-5 - RM-5 - RM-5 - RM-5 - RM-5 - RM-5 - RT-4 - RM-5 - RT-4 - RM-5 - RT-5 - RM-5 - | 4 GRAND BOULEVARD 4 GRAND BOULEVARD 4 GRAND BOULEVARD 5 AND BOULEVARD 4 NEAR SOUTH SIDE 4 OAKLAND 4 GRAND BOULEVARD 4 GRAND BOULEVARD 4 GRAND BOULEVARD 4 GRAND BOULEVARD 4 OAKLAND 3 DOUGLAS 4 GRAND BOULEVARD 5 GRAND BOULEVARD 5 GRAND BOULEVARD 6 GRAND BOULEVARD 7 GRAND BOULEVARD | Partially Verified - | 3/25/1983 - 3/25/1983 - - - - - - - - - - - - - - |
| 17-35-103-013-0000 20-03-210-062-0000 20-03-219-014-0000 20-03-219-014-0000 17-27-201-006-0000 20-03-219-013-0000 20-03-219-03-0000 20-03-219-025-0000 17-34-410-008-0000 20-03-219-025-0000 17-34-410-007-0000 17-27-409-067-0000 20-10-214-032-0000 20-10-210-033-0000 20-10-215-004-0000 20-10-213-006-0000 20-10-213-006-0000 20-10-233-0027-0000 17-34-410-007-0000 17-34-321-004-0000 20-03-230-027-0000 17-34-410-017-0000 | 868 E OAKWOOD BLVD 664 E 46TH ST 3923 S VINCENNES AVE 709 E BOWEN AVE 2301 S DR MARTIN LUTHER KING JR DR 4141 S DREXEL BLVD 3800 S LAKE PARK AVE 4644 S EVANS AVE 706 E 42ND ST 3615 S ELLIS AVE 638 E 44TH ST 6313 S ELLIS AVE 2930 S ELLIS AVE 4823 S EVANS AVE 4153 S VINCENNES AVE 4850 S ST LAWRENCE AVE 4811 S LANGLEY AVE 4720 S EVANS AVE 309 S STATE ST 3044 S GREENWOOD AVE 3637 S ELLIS AVE | Owned by City | - RM-5 RT-4 PD33: RM-5 RM-5 RM-5 RT-4 RM-5 RT-4 RM-5 RT-4 RM-5 RT-4 RM-5 PD 11: RM-5 PD5-2 RM-5 RM-5 RM-5 RM-5 RM-5 RM-5 RM-5 RM-5 | 4 GRAND BOULEVARD 4 GRAND BOULEVARD 4 GRAND BOULEVARD 4 NEAR SOUTH SIDE 4 OAKLAND 4 OAKLAND 4 GRAND BOULEVARD 4 GRAND BOULEVARD 4 GRAND BOULEVARD 4 OAKLAND 3 OAKLAND 4 GRAND BOULEVARD 5 OAKLAND 5 OAKLAND 6 GRAND BOULEVARD 6 GRAND BOULEVARD 7 GRAND BOULEVARD 8 GRAND BOULEVARD 9 GRAND BOULEVARD | Partially Verified - Unverified - Partially Verified - | 3/25/1983 - - - - - - - - - - - - - - - - - - - |
| 17-35-103-013-0000 20-03-419-037-0000 20-03-219-016-62-0000 20-03-219-014-0000 17-27-201-005-0000 20-02-13-025-0000 17-35-101-075-0000 20-03-219-025-0000 17-34-410-008-0000 20-03-404-041-0000 17-34-410-007-0000 20-10-214-032-0000 20-10-214-032-0000 20-10-213-005-0000 20-10-213-005-0000 20-10-213-005-0000 20-10-233-027-0000 17-34-321-004-0000 20-02-303-027-0000 17-34-3410-17-0000 20-03-305-020-0000 20-10-23-005-0000 20-10-213-005-0000 | 868 E OAKWOOD BLVD 664 E 46TH ST 3923 S VINCENNES AVE 709 E BOWEN AVE 2301 S DR MARTIN LUTHER KING JR DR 4141 S DREKEB BLVD 3800 S LAKE PARK AVE 4644 S EVANS AVE 706 E 42ND ST 3615 S ELLIS AVE 638 E 44TH ST 3613 S ELLIS AVE 2930 S ELLIS AVE 4823 S EVANS AVE 4823 S EVANS AVE 4825 S T LAWRENCE AVE 4811 S LANGLEY AVE 4811 S LANGLEY AVE 4720 S EVANS AVE 309 S STATE ST 4304 S GREENWOOD AVE 3637 S ELLIS AVE 4314 S EVANS AVE | Owned by City | - RM-5 RT-4 PD 33: RM-5 RM-5 RM-5 RM-5 RM-5 RM-5 RM-5 RM-5 | 4 GRAND BOULEVARD 4 GRAND BOULEVARD 4 GRAND BOULEVARD 4 GRAND BOULEVARD 7 OAKLAND 6 OAKLAND 6 GRAND BOULEVARD 7 OAKLAND 7 OAKLAND 7 OAKLAND 7 OAKLAND 8 GRAND BOULEVARD 8 OAKLAND 8 GRAND BOULEVARD 9 OAKLAND 8 GRAND BOULEVARD 9 OAKLAND 9 GRAND BOULEVARD 9 OAKLAND 9 OAKLAND 9 OAKLAND 9 OAKLAND | Partially Verified - | 3/25/1983 - |
| 17-35-103-013-0000 20-03-219-01-062-0000 20-03-219-014-0000 17-27-201-006-0000 20-03-219-014-0000 17-35-101-075-0000 20-03-219-038-0000 20-03-219-025-0000 17-34-410-008-0000 20-03-219-025-0000 17-34-410-007-0000 17-34-410-007-0000 17-27-099-067-0000 20-10-219-035-0000 20-10-219-0000 20-10-219-0000 20-10-219-0000 20-10-219-0000 20-10-219-0000 20-10-219-0000 20-10-219-0000 17-34-410-017-0000 17-34-410-017-0000 17-34-410-017-0000 17-34-410-017-0000 | 868 E OAKWOOD BLVD 664 E 46TH ST 3923 S VINCENNES AVE 709 E BOWEN AVE 2301 S DR MARTIN LUTHER KING JR DR 4141 S DREXEL BLVD 3800 S LAKE PARK AVE 4644 S EVANS AVE 706 E 42ND ST 3615 S ELLIS AVE 638 E 44TH ST 3613 S ELLIS AVE 2930 S ELLIS AVE 4823 S EVANS AVE 4153 S VINCENNES AVE 4850 S ST LAWRENCE AVE 4850 S ST LAWRENCE AVE 4811 S LANGLEY AVE 4720 S EVANS AVE 4720 S EVANS AVE 309 S STATE ST 4304 S GREENWOOD AVE 3637 S ELLIS AVE 4314 S EVANS AVE | Owned by City | - RM-5 - RT-4 - RM-5 - RT-5 - RM-5 - RM-5 - RM-5 - RM-5 - RT-4 - RM-5 - RT-4 - RM-5 - RT-4 - RM-5 - P0 1:1 - RM-5 - P0 1:1 - RM-5 - RM- | 4 GRAND BOULEVARD 4 GRAND BOULEVARD 4 GRAND BOULEVARD 5 NEAR SOUTH SIDE 4 OAKLAND 4 OAKLAND 4 GRAND BOULEVARD 4 GRAND BOULEVARD 4 GRAND BOULEVARD 4 GRAND BOULEVARD 4 OAKLAND 3 DOULEVARD 4 OAKLAND 6 GRAND BOULEVARD 4 OAKLAND 4 GRAND BOULEVARD 4 OAKLAND 4 OAKLAND | Partially Verified - | 3/25/1983 - 3/25/1983 |
| 17-35-103-013-0000 20-03-419-037-0000 20-03-219-016-62-0000 20-03-219-014-0000 17-27-201-005-0000 20-02-13-025-0000 17-35-101-075-0000 20-03-219-025-0000 17-34-410-008-0000 20-03-404-041-0000 17-34-410-007-0000 20-10-214-032-0000 20-10-214-032-0000 20-10-213-005-0000 20-10-213-005-0000 20-10-213-005-0000 20-10-233-027-0000 17-34-321-004-0000 20-02-303-027-0000 17-34-3410-17-0000 20-03-305-020-0000 20-10-23-005-0000 20-10-213-005-0000 | 868 E OAKWOOD BLVD 664 E 46TH ST 3923 S VINCENNES AVE 709 E BOWEN AVE 2301 S DR MARTIN LUTHER KING JR DR 4141 S DREKEB BLVD 3800 S LAKE PARK AVE 4644 S EVANS AVE 706 E 42ND ST 3615 S ELLIS AVE 638 E 44TH ST 3613 S ELLIS AVE 2930 S ELLIS AVE 4823 S EVANS AVE 4823 S EVANS AVE 4825 S T LAWRENCE AVE 4811 S LANGLEY AVE 4811 S LANGLEY AVE 4720 S EVANS AVE 309 S STATE ST 4304 S GREENWOOD AVE 3637 S ELLIS AVE 4314 S EVANS AVE | Owned by City | - RM-5 RT-4 PD 33: RM-5 RM-5 RM-5 RM-5 RM-5 RM-5 RM-5 RM-5 | 4 GRAND BOULEVARD 4 GRAND BOULEVARD 4 GRAND BOULEVARD 4 GRAND BOULEVARD 7 OAKLAND 6 OAKLAND 6 GRAND BOULEVARD 7 OAKLAND 7 OAKLAND 7 OAKLAND 7 OAKLAND 8 GRAND BOULEVARD 8 OAKLAND 8 GRAND BOULEVARD 9 OAKLAND 8 GRAND BOULEVARD 9 OAKLAND 9 GRAND BOULEVARD 9 OAKLAND 9 OAKLAND 9 OAKLAND 9 OAKLAND | Partially Verified - | 3/25/1983 - |
| 17-35-103-013-0000 20-03-219-01-062-0000 20-03-219-014-0000 17-27-201-006-0000 20-03-219-014-0000 17-35-101-075-0000 20-03-219-035-0000 21-03-219-025-0000 17-34-410-008-0000 20-03-219-025-0000 17-34-410-007-0000 17-27-409-067-0000 20-10-214-032-0000 20-10-210-033-0000 20-10-215-004-0000 20-10-213-006-0000 20-10-213-006-0000 20-10-23-006-0000 21-34-410-017-0000 17-34-410-017-0000 20-03-317-004-0000 20-03-317-004-0000 20-10-31-004-0000 20-10-31-004-0000 20-10-31-004-0000 20-10-31-004-0000 20-10-31-004-0000 20-10-31-004-0000 20-10-31-004-0000 20-10-31-004-0000 20-10-31-004-0000 20-10-31-004-0000 20-10-31-004-0000 20-10-31-004-0000 20-10-31-004-0000 20-10-31-004-0000 20-10-31-004-0000 | 868 E OAKWOOD BLVD 664 E 46TH ST 3923 S VINCENNES AVE 709 E BOWEN AVE 2301 S DR MARTIN LUTHER KING JR DR 4141 S DREXEL BLVD 3800 S LAKE PARK AVE 4644 S EVANS AVE 706 E 42ND ST 3615 S ELLIS AVE 638 E 44TH ST 3613 S ELLIS AVE 2930 S ELLIS AVE 4823 S EVANS AVE 4153 S VINCENNES AVE 4850 S ST LAWRENCE AVE 4850 S ST LAWRENCE AVE 4811 S LANGLEY AVE 4720 S EVANS AVE 309 S STATE ST 3044 S GREENWOOD AVE 3637 S ELLIS AVE 4314 S EVANS AVE 4314 S EVANS AVE 4314 S EVANS AVE 536 S TS ELLIS AVE | Owned by City | - RM-5 - RT-4 - PD 33 - RM-5 - PD 11: - RM-5 - POS-2 - RM-5 | 4 GRAND BOULEVARD 4 GRAND BOULEVARD 4 GRAND BOULEVARD 4 GRAND BOULEVARD 7 AND BOULEVARD 4 OAKLAND 4 OAKLAND 6 GRAND BOULEVARD 7 AND BOULEVARD 7 AND BOULEVARD 8 AND BOULEVARD 9 GRAND BOULEVARD 9 AND | Partially Verified - Unverified - Partially Verified - | 3/25/1983 |
| 17-35-103-013-0000 20-03-419-037-0000 20-03-219-016-62-0000 20-03-219-014-0000 17-27-201-006-00000 20-02-13-025-0000 17-35-101-075-0000 20-03-219-025-0000 17-34-410-008-0000 20-03-404-041-0000 17-34-410-007-0000 20-10-214-032-0000 20-10-214-032-0000 20-10-213-006-0000 20-10-213-006-0000 20-10-233-021-0000 17-34-321-004-0000 20-10-23-007-0000 17-34-34-10-017-0000 20-03-217-0000 17-34-410-038-0000 20-02-103-038-0000 17-35-101-007-0000 17-35-101-007-0000 | 868 E OAKWOOD BLVD 664 E 46TH ST 3923 S VINCENNES AVE 709 E BOWEN AVE 2301 S DR MARTIN LUTHER KING JR DR 4141 S DREKEB LIVD 3800 S LAKE PARK AVE 4644 S EVANS AVE 706 E 42ND ST 3615 S ELLIS AVE 638 E 44TH ST 3613 S ELLIS AVE 2930 S ELLIS AVE 4823 S EVANS AVE 4823 S EVANS AVE 4823 S EVANS AVE 4825 S T LAWRENCE AVE 4811 S LANGLEY AVE 4720 S EVANS AVE 309 S STATE ST 4304 S GREENWOOD AVE 3637 S ELLIS AVE 4314 S EVANS AVE 4314 S EVANS AVE 538 E 37TH ST 3982 S ELLIS AVE 3713 S ELLIS AVE | Owned by City | - RM-5 - RT-4 - PD 33 - RM-5 - RM-5 - RM-5 - RM-5 - RM-5 - RT-4 - RM-5 - PD 11: - RM-5 - POS-2 - RM-5 | 4 GRAND BOULEVARD 4 GRAND BOULEVARD 4 GRAND BOULEVARD 4 GRAND BOULEVARD 7 OAKLAND 4 OAKLAND 4 GRAND BOULEVARD 4 OAKLAND 6 GRAND BOULEVARD 7 OAKLAND 7 OAKLAND 7 OAKLAND 8 GRAND BOULEVARD 9 OAKLAND 8 GRAND BOULEVARD 9 OAKLAND 9 OAKLAND 10 OAKLAND 10 OOLLEVARD 11 GRAND BOULEVARD 12 GRAND BOULEVARD 13 GRAND BOULEVARD 14 GRAND BOULEVARD 15 GRAND BOULEVARD 16 GRAND BOULEVARD 17 OAKLAND 18 OAKLAND | Partially Verified - Verified | 3/25/1983 - |
| 17-35-103-013-0000 20-03-419-037-0000 20-03-219-014-0000 17-27-201-005-0000 20-03-219-014-0000 17-35-101-075-0000 20-03-219-025-0000 17-35-101-075-0000 20-03-219-025-0000 17-34-410-008-0000 20-03-404-041-0000 17-34-410-007-0000 20-10-214-032-0000 20-10-214-032-0000 20-10-213-005-0000 20-10-213-005-0000 17-34-321-004-0000 20-10-235-021-0000 17-34-410-038-0000 20-02-03-10-388-0000 17-35-101-007-0000 17-35-101-007-0000 20-10-213-010000 20-10-213-017-0000 20-10-213-017-0000 20-10-213-017-0000 20-10-213-017-0000 20-10-213-017-0000 20-10-213-017-0000 20-10-213-017-0000 20-10-213-017-0000 20-10-213-017-0000 20-10-213-017-0000 20-10-213-017-00000 20-10-213-017-00000 20-10-213-017-00000 20-10-213-017-00000 20-10-213-017-00000 | 868 E OAKWOOD BLVD 664 E 4GTH ST 3923 S VINCENNES AVE 709 E BOWEN AVE 2301 S DR MARTIN LUTHER KING JR DR 4141 S DREKEB BLVD 3800 S LAKE PARK AVE 4644 S EVANS AVE 706 E 42ND ST 3615 S ELLIS AVE 638 E 44TH ST 3613 S ELLIS AVE 2930 S ELLIS AVE 4823 S EVANS AVE 4823 S EVANS AVE 4850 S ST LAWRENCE AVE 4811 S LANGLEY AVE 4870 S EVANS AVE 309 S STATE ST 4304 S GREENWOOD AVE 3637 S ELLIS AVE 4314 S EVANS AVE 4314 S EVANS AVE 4315 S S TLAST ST 4304 S GREENWOOD AVE 3637 S ELLIS AVE 4314 S EVANS AVE 4315 S S TH ST 3982 S ELLIS AVE 4817 S LANGLEY AVE 4817 S LANGLEY AVE 4518 S TH ST 3982 S ELLIS AVE 4817 S LANGLEY AVE 4817 S LANGLEY AVE 4817 S LANGLEY AVE 4518 S TH ST 3982 S ELLIS AVE 4817 S LANGLEY AVE | Owned by City | - RM-5 - RT-4 - PD 33 - RM-5 - PD 11: - RM-5 - POS-2 - RM-5 - RM- | 4 GRAND BOULEVARD 4 GRAND BOULEVARD 4 GRAND BOULEVARD 4 GRAND BOULEVARD 7 OAKLAND 6 OAKLAND 6 GRAND BOULEVARD 7 OAKLAND 7 OAKLAND 7 OAKLAND 7 OAKLAND 8 OAKLAND 8 OAKLAND 8 OAKLAND 8 OAKLAND 9 OAKLAND | Partially Verified - Partially | 3/25/1983 - 3/25/1983 |
| 17-35-103-013-0000 20-03-219-01-062-0000 20-03-219-014-0000 17-27-201-006-0000 20-03-219-014-0000 17-35-101-075-0000 20-03-219-025-0000 17-35-101-075-0000 20-03-219-025-0000 17-34-410-008-0000 20-03-219-025-0000 17-34-410-007-0000 17-27-409-067-0000 20-10-210-033-0000 20-10-210-033-0000 20-10-210-033-0000 20-10-210-033-0000 20-10-210-033-0000 20-10-210-033-0000 20-10-210-033-0000 20-10-210-033-0000 20-10-210-033-0000 20-10-213-035-0000 17-34-410-017-0000 20-03-101-031-0000 20-03-101-0000 20-03-101-0000 20-03-101-0000 20-03-101-0000 20-03-101-0000 20-03-101-0000 20-03-101-0000 20-03-101-0000 20-03-11-0000 20-03-211-009-0000 20-03-211-009-0000 20-03-211-009-0000 | 868 E OAKWOOD BLVD 664 E 46TH ST 3923 S VINCENNES AVE 709 E BOWEN AVE 2301 S DR MARTIN LUTHER KING JR DR 4141 S DREXEL BLVD 3800 S LAKE PARK AVE 4644 S EVANS AVE 706 E 42ND ST 3615 S ELLIS AVE 638 E 44TH ST 3613 S ELLIS AVE 2930 S ELLIS AVE 4823 S EVANS AVE 4153 S VINCENNES AVE 4850 S ST LAWRENCE AVE 4811 S LANGLEY AVE 4720 S EVANS AVE 303 S STATE ST 3040 S GREENWOOD AVE 3637 S ELLIS AVE 4314 S EVANS AVE 4314 S EVANS AVE 4314 S EVANS AVE 4315 S ELLIS AVE 4314 S EVANS AVE 4315 S ELLIS AVE 4314 S EVANS AVE 5637 S ELLIS AVE 4315 S LANGLEY AVE 4315 S ELLIS AVE | Owned by City | - RM-5 - RT-4 - PD 33 - RM-5 - RM-5 - RM-5 - RM-5 - RT-4 - RM-5 - RT-4 - RM-5 - RT-4 - RM-5 - PD 11: - RM-5 - PO 5-2 - RM-5 | 4 GRAND BOULEVARD 4 GRAND BOULEVARD 4 GRAND BOULEVARD 4 NEAR SOUTH SIDE 4 OAKLAND 4 OAKLAND 4 GRAND BOULEVARD 4 GRAND BOULEVARD 4 GRAND BOULEVARD 4 OAKLAND 6 GRAND BOULEVARD 4 OAKLAND 6 GRAND BOULEVARD 6 GRAND BOULEVARD 6 GRAND BOULEVARD 7 GRAND BOULEVARD 7 GRAND BOULEVARD 8 GRAND BOULEVARD 9 OAKLAND 9 GRAND BOULEVARD 9 OAKLAND 9 OAKLAND 9 OAKLAND 9 OAKLAND 9 GRAND BOULEVARD 9 OAKLAND 9 OAKLAND 9 OAKLAND 9 OAKLAND 9 GRAND BOULEVARD 9 OAKLAND | Partially Verified - Partially | 3/25/1983 - |
| 17-35-103-013-0000 20-03-219-016-20000 20-03-219-014-0000 20-03-219-014-0000 17-27-201-006-0000 20-03-219-014-0000 17-35-101-075-0000 20-03-219-025-0000 17-34-410-008-0000 20-03-219-025-0000 17-34-410-007-0000 17-27-409-067-0000 20-10-214-032-0000 20-10-210-033-0000 20-10-215-003-0000 20-10-215-003-0000 20-10-215-003-0000 20-10-215-003-0000 20-10-215-003-0000 20-10-215-003-0000 20-10-215-003-0000 20-10-215-003-0000 20-10-215-003-0000 20-10-215-003-0000 20-10-215-003-0000 20-10-215-003-0000 20-10-213-003-0000 20-211-007-0000 20-03-211-007-0000 20-03-211-009-0000 20-03-211-009-0000 20-03-211-009-0000 20-03-210-008-0000 20-03-210-008-0000 | 868 E OAKWOOD BLVD 664 E 46TH ST 3923 S VINCENNES AVE 709 E BOWEN AVE 2301 S DR MARTIN LUTHER KING JR DR 4141 S DREXEL BLVD 3800 S LAKE PARK AVE 4644 S EVANS AVE 706 E 42ND ST 3615 S ELLIS AVE 638 E 44TH ST 3613 S ELLIS AVE 2930 S ELLIS AVE 4823 S EVANS AVE 4823 S EVANS AVE 4850 S ST LAWRENCE AVE 4811 S LANGLEY AVE 4720 S EVANS AVE 309 S STATE ST 4304 S GREENWOOD AVE 3637 S ELLIS AVE 4314 S EVANS AVE 7313 S ELLIS AVE 4314 S EVANS AVE 4314 S EVANS AVE 4315 S LANGLEY AVE 4314 S EVANS AVE 4314 S EVANS AVE 5373 S ELLIS AVE 4314 S EVANS AVE 5373 S ELLIS AVE 43713 S ELLIS AVE | Owned by City | - RM-5 - RT-4 - PD 33 - RM-5 - PO 111 - RM-5 - PO 5-2 - RM-5 - RM | 4 GRAND BOULEVARD 4 GRAND BOULEVARD 4 GRAND BOULEVARD 4 GRAND BOULEVARD 4 OAKLAND 4 OAKLAND 4 GRAND BOULEVARD 4 OAKLAND 4 GRAND BOULEVARD 4 OAKLAND 6 GRAND BOULEVARD 6 OAKLAND 7 OAKLAND 7 OAKLAND 8 OOLLEVARD 9 OAKLAND 9 OOLLEVARD 9 OAKLAND 10 OOLLEVARD 11 GRAND BOULEVARD 12 GRAND BOULEVARD 13 GRAND BOULEVARD 14 GRAND BOULEVARD 15 GRAND BOULEVARD 16 GRAND BOULEVARD 17 OAKLAND 18 OAKLAND 19 OAKLAND | Partially Verified - | 3/25/1983 |
| 17-35-103-013-0000 20-03-419-037-0000 20-03-219-016-62-0000 20-03-219-014-0000 17-27-201-005-0000 20-02-13-025-0000 17-35-101-075-0000 20-03-219-025-0000 17-34-410-008-0000 20-03-404-041-0000 17-27-409-067-0000 20-10-214-032-0000 20-10-213-005-0000 20-10-213-005-0000 20-10-213-005-0000 17-34-410-00000 20-10-213-005-0000 20-10-213-005-0000 20-10-213-005-0000 17-34-410-038-0000 20-02-03-303-0000 17-35-101-007-0000 20-10-213-017-0000 20-10-213-017-0000 20-10-213-017-0000 20-10-213-017-0000 20-10-213-017-0000 20-10-213-017-0000 20-03-211-009-0000 20-03-211-009-0000 20-03-03-021-0000 20-03-03-011-0000 20-03-03-011-0000 20-03-03-011-0000 20-03-03-025-0000 | 868 E OAKWOOD BLVD 664 E 46TH ST 3923 S VINCENNES AVE 709 E BOWEN AVE 2301 S DR MARTIN LUTHER KING JR DR 4141 S DREKEB BLVD 3800 S LAKE PARK AVE 4644 S EVANS AVE 706 E 42ND ST 3615 S ELLIS AVE 638 E 44TH ST 3613 S ELLIS AVE 2930 S ELLIS AVE 4823 S EVANS AVE 4823 S EVANS AVE 4850 S ST LAWRENCE AVE 4811 S LANGLEY AVE 4870 S EVANS AVE 309 S STATE ST 4304 S GREENWOOD AVE 3637 S ELLIS AVE 4314 S EVANS AVE 4314 S EVANS AVE 4315 S S TLAGER ST 4304 S GREENWOOD AVE 4367 S ELLIS AVE 4314 S EVANS AVE 4314 S EVANS AVE 5758 E 37TH ST 3982 S ELLIS AVE 4871 S LANGLEY AVE 4871 S LANGLEY AVE 4875 S LANGLEY AVE 4875 S LONGLEY AVE 4875 S S TH ST 3975 S OREKEL BLVD 4533 S EVANS AVE 40333 S EVANS AVE 40333 S EVANS AVE | Owned by City | - RM-5 - RT-4 - RM-5 - RT-5 - RM-5 - RM-5 - RM-5 - RM-5 - RT-4 - RM-5 - RT-4 - RM-5 - RT-4 - RM-5 - | 4 GRAND BOULEVARD 4 GRAND BOULEVARD 4 GRAND BOULEVARD 4 GRAND BOULEVARD 4 OAKLAND 4 OAKLAND 4 GRAND BOULEVARD 4 GRAND BOULEVARD 4 GRAND BOULEVARD 4 OAKLAND 3 DOUGLAS 4 GRAND BOULEVARD 6 GRAND BOULEVARD 7 GRAND BOULEVARD 9 GRAND BOULEVARD 1 GRAND BOULEVARD 1 GRAND BOULEVARD 1 GRAND BOULEVARD 2 GRAND BOULEVARD 3 OAKLAND 4 OAKLAND 4 OAKLAND 5 OAKLAND 5 OAKLAND 5 OAKLAND 6 GRAND BOULEVARD 7 OAKLAND 7 OAKLAND 7 OAKLAND 8 GRAND BOULEVARD 8 OAKLAND 9 OAKLAND | Partially Verified - Partially | 3/25/1983 - |
| 17-35-103-013-0000 20-03-219-01-062-0000 20-03-219-014-0000 17-27-201-006-0000 20-03-219-014-0000 17-35-101-075-0000 20-03-219-03-0000 20-03-219-03-0000 20-03-219-03-0000 17-34-410-008-0000 17-34-410-008-0000 17-34-410-007-0000 17-27-409-067-0000 20-10-210-033-0000 20-10-210-033-0000 20-10-210-033-0000 20-10-210-033-0000 20-10-210-033-0000 20-10-210-033-0000 20-10-210-033-0000 20-10-210-033-0000 20-10-210-033-0000 20-10-210-033-0000 20-10-213-017-0000 20-03-217-004-0000 20-03-217-004-0000 20-03-211-007-0000 20-03-211-007-0000 20-03-211-007-0000 20-03-404-0022-0000 20-03-420-011-0000 20-03-219-011-0000 20-03-219-011-0000 20-03-219-011-0000 20-03-219-011-0000 20-03-219-011-0000 20-03-219-011-0000 | 868 E OAKWOOD BLVD 664 E 46TH ST 3923 S VINCENNES AVE 709 E BOWEN AVE 2301 S DR MARTIN LUTHER KING JR DR 4141 S DREXEL BLVD 3800 S LAKE PARK AVE 4644 S EVANS AVE 706 E 42ND ST 3615 S ELLIS AVE 638 E 44TH ST 3613 S ELLIS AVE 2930 S ELLIS AVE 4823 S EVANS AVE 4153 S VINCENNES AVE 4850 S ST LAWRENCE AVE 4811 S LANGLEY AVE 4720 S EVANS AVE 4720 S EVANS AVE 4314 S EVANS AVE 303 S STATE ST 3982 S ELLIS AVE 4314 S EVANS AVE 4314 S EVANS AVE 4314 S EVANS AVE 4315 S LANGLEY AVE 4314 S EVANS AVE 5637 S ELLIS AVE 4314 S EVANS AVE 5637 S ELLIS AVE 4847 S LANGLEY AVE 4517 S LAKE PARK AVE 705 E 40TH ST 3975 S DREXEL BLVD 4533 S EVANS AVE 4546 S UNIVERSITY AVE 4416 S UNIVERSITY AVE 4416 S UNIVERSITY AVE | Owned by City | - RM-5 - RT-4 - PD 33 - RM-5 - PD 11: - RM-5 - PO 5-2 - RM-5 - RM | 4 GRAND BOULEVARD 4 GRAND BOULEVARD 4 GRAND BOULEVARD 4 NEAR SOUTH SIDE 4 OAKLAND 4 OAKLAND 4 GRAND BOULEVARD 4 GRAND BOULEVARD 4 GRAND BOULEVARD 4 OAKLAND 6 GRAND BOULEVARD 4 OAKLAND 6 GRAND BOULEVARD 6 GRAND BOULEVARD 6 GRAND BOULEVARD 7 GRAND BOULEVARD 8 GRAND BOULEVARD 9 OAKLAND | Partially Verified - Unverified - Partially Verified - | 3/25/1983 - |
| 17-35-103-013-0000 20-03-219-016-20000 20-03-219-014-0000 20-03-219-014-0000 17-27-201-006-0000 20-03-219-014-0000 17-35-101-075-0000 20-03-219-025-0000 17-34-31-008-0000 20-03-219-025-0000 17-34-410-007-0000 17-27-409-067-0000 20-10-214-032-0000 20-10-214-032-0000 20-10-215-001-0000 20-10-215-001-0000 17-34-410-017-0000 17-34-410-017-0000 20-10-215-018-0000 20-10-215-018-0000 20-10-215-018-0000 20-10-215-018-0000 20-10-215-018-0000 20-10-215-018-0000 20-10-215-018-0000 20-10-215-018-0000 20-10-215-018-0000 20-10-213-018-0000 20-10-213-018-0000 20-10-213-018-0000 20-03-211-009-0000 20-03-211-009-0000 20-03-210-00000 20-03-210-000000 20-03-210-0000000 20-03-210-000000000000000000000000000000 | 868 E OAKWOOD BLVD 664 E 46TH ST 3923 S VINCENNES AVE 709 E BOWEN AVE 2301 S DR MARTIN LUTHER KING JR DR 4141 S DREXEL BLVD 3800 S LAKE PARK AVE 4644 S EVANS AVE 706 E 42ND ST 3615 S ELLIS AVE 638 E 44TH ST 3613 S ELLIS AVE 2930 S ELLIS AVE 4823 S EVANS AVE 4823 S EVANS AVE 4850 S ST LAWRENCE AVE 4811 S LANGLEY AVE 4720 S EVANS AVE 309 S STATE ST 4304 S GREENWOOD AVE 3637 S ELLIS AVE 4314 S EVANS AVE 7313 S ELLIS AVE 4315 S LANGLEY AVE 4517 S LAKE PARK AVE 705 E 40TH ST 707 S D REXEL BLVD 4533 S EVANS AVE 4545 S D REXEL BLVD 4543 S EVANS AVE 4546 S UNIVERSITY AVE 4446 S UNIVERSITY AVE 4446 S UNIVERSITY AVE 4153 S LANGLEY AVE | Owned by City | - RM-5 - RT-4 - PD 33 - RM-5 - PO 11: - RM-5 - PO 5-2 - RM-5 - RM | 4 GRAND BOULEVARD 4 GRAND BOULEVARD 4 GRAND BOULEVARD 4 GRAND BOULEVARD 4 OAKLAND 4 OAKLAND 4 GRAND BOULEVARD 4 GRAND BOULEVARD 4 GRAND BOULEVARD 4 OAKLAND 3 4 DOUGLAS 4 GRAND BOULEVARD 4 GRAND BOULEVARD 6 GRAND BOULEVARD 7 GRAND BOULEVARD 8 GRAND BOULEVARD 9 GRAND BOULEVARD 9 GRAND BOULEVARD 1 GRAND BOULEVARD 1 GRAND BOULEVARD 1 GRAND BOULEVARD 2 GRAND BOULEVARD 3 GRAND BOULEVARD 4 GRAND BOULEVARD 4 OAKLAND 4 GRAND BOULEVARD 5 GRAND BOULEVARD 6 GRAND BOULEVARD 7 OAKLAND 7 OAKLAND 8 GRAND BOULEVARD 9 OAKLAND 9 OAKLAND 9 OAKLAND 9 OAKLAND 9 GRAND BOULEVARD 9 OAKLAND 9 OAKLAND 9 GRAND BOULEVARD 9 OAKLAND 9 OAKLAND 9 GRAND BOULEVARD 9 OAKLAND | Partially Verified - Partially | 3/25/1983 - |
| 17-35-103-013-0000 20-03-219-013-0000 20-03-219-014-0000 20-03-219-014-0000 17-27-201-006-0000 20-03-219-013-025-0000 17-35-101-075-0000 20-03-219-025-0000 17-34-410-008-0000 20-03-219-025-0000 17-34-410-008-0000 20-03-404-00000 20-03-219-0000 20-10-219-03-0000 20-10-219-03-0000 20-10-219-03-0000 20-10-219-03-0000 20-10-219-03-0000 20-10-219-03-0000 20-10-219-03-0000 17-34-410-017-0000 20-03-03-05-0000 17-34-410-017-0000 20-03-03-0000 17-34-10-0000 20-03-03-0000 20-03-03-0000 20-03-03-0000 20-03-03-0000 20-03-03-0000 20-03-03-0000 20-03-03-0000 20-03-03-03-0000 20-03-03-03-0000 20-03-219-010-0000 20-03-219-010-0000 20-03-219-010-0000 20-03-219-010-0000 20-03-219-010-0000 20-03-219-010-0000 20-03-219-010-0000 20-03-219-010-0000 20-03-219-010-0000 20-03-219-010-0000 20-03-219-010-0000 20-03-219-010-0000 20-03-219-010-0000 | 868 E OAKWOOD BLVD 664 E 46TH ST 3923 S VINCENNES AVE 709 E BOWEN AVE 2301 S DR MARTIN LUTHER KING JR DR 4141 S DREXEL BLVD 3800 S LAKE PARK AVE 4644 S EVANS AVE 706 E 42ND ST 3615 S ELLIS AVE 638 E 44TH ST 3613 S ELLIS AVE 4823 S EVANS AVE 4833 S EVANS AVE 4850 S ST LAWRENCE AVE 4850 S ST LAWRENCE AVE 4811 S LANGLEY AVE 4720 S EVANS AVE 4720 S EVANS AVE 3637 S ELLIS AVE 4840 S S TLAWRENCE AVE 4811 S LANGLEY AVE 4720 S EVANS AVE 758 E 3TH ST 3982 S ELLIS AVE 4847 S LALIS AVE 4847 S LANGLEY AVE 4517 S LAKE PARK AVE 705 E 40TH ST 3975 S DREXEL BLVD 4533 S EVANS AVE 4465 S UNIVERSITY AVE 4153 S LANGLEY AVE | Owned by City | - RM-5 - RT-4 - RM-5 - RM-5 - RM-5 - RM-5 - RM-5 - RM-5 - RT-4 - RM-5 - RT-4 - RM-5 - | 4 GRAND BOULEVARD 4 GRAND BOULEVARD 4 GRAND BOULEVARD 4 GRAND BOULEVARD 4 OAKLAND 4 OAKLAND 4 GRAND BOULEVARD 4 GRAND BOULEVARD 4 GRAND BOULEVARD 4 OAKLAND 3 DOUGLAS 5 GRAND BOULEVARD 4 GRAND BOULEVARD 6 GRAND BOULEVARD 7 GRAND BOULEVARD 9 GRAND BOULEVARD 1 GRAND BOULEVARD 1 GRAND BOULEVARD 1 GRAND BOULEVARD 2 GRAND BOULEVARD 3 OAKLAND 4 OAKLAND 4 OAKLAND 5 OAKLAND 5 OAKLAND 6 GRAND BOULEVARD 7 OAKLAND 7 OAKLAND 7 OAKLAND 8 GRAND BOULEVARD 9 OAKLAND 9 OAKLAND 9 GRAND BOULEVARD 9 OAKLAND | Partially Verified - Partially | 3/25/1983 - |
| 17-35-103-013-0000 20-03-219-01-062-0000 20-03-219-014-0000 17-27-201-006-0000 20-03-219-014-0000 17-35-101-075-0000 20-03-219-025-0000 17-35-101-075-0000 20-03-219-025-0000 17-34-410-008-0000 20-03-219-025-0000 17-34-410-007-0000 17-27-409-067-0000 20-10-210-033-0000 20-10-210-033-0000 20-10-210-033-0000 20-10-210-033-0000 20-10-210-033-0000 20-10-210-033-0000 20-10-210-033-0000 20-10-210-033-0000 20-10-210-033-0000 20-10-213-017-0000 20-10-213-017-0000 20-03-217-004-0000 20-03-217-004-0000 20-03-217-005-0000 20-03-219-010-0000 20-03-211-0000 20-03-211-0000 20-03-219-010-0000 20-03-219-010-0000 20-03-219-010-0000 20-03-219-010-0000 20-03-219-010-0000 20-03-219-010-0000 20-03-219-010-0000 20-03-219-010-0000 20-03-219-010-0000 20-03-219-010-0000 20-03-219-010-0000 20-03-219-010-0000 20-03-219-010-0000 20-03-219-010-0000 20-03-215-010-0000 20-03-215-010-0000 20-03-225-014-0000 20-03-225-014-0000 | 868 E OAKWOOD BLVD 664 E 46TH ST 3923 S VINCENNES AVE 709 E BOWEN AVE 2301 S DR MARTIN LUTHER KING JR DR 4141 S DREXEL BLVD 3800 S LAKE PARK AVE 4644 S EVANS AVE 706 E 42ND ST 3615 S ELLIS AVE 638 E 44TH ST 3613 S ELLIS AVE 2930 S ELLIS AVE 4823 S EVANS AVE 4153 S VINCENNES AVE 4850 S ST LAWRENCE AVE 4811 S LANGLEY AVE 4712 S EVANS AVE 4720 S EVANS AVE 4720 S EVANS AVE 4731 S ELLIS AVE 309 S STATE ST 3982 S ELLIS AVE 4314 S EVANS AVE 4314 S EVANS AVE 4315 S ELLIS AVE 4315 S EVANS AVE 4315 S EVANS AVE 4314 S EVANS AVE 4315 S ELLIS AVE 4315 S EVANS AVE 4315 S EVANS AVE 4315 S ELLIS AVE 4315 S EVANS AVE 4315 S EVANS AVE 4517 S LAKE PARK AVE 705 E 40TH ST 3982 S ELLIS AVE 4415 S LANGLEY AVE 4513 S LANGLEY AVE 4513 S LANGLEY AVE 4513 S LANGLEY AVE 4514 S LANGLEY AVE 4515 S LANGLEY AVE 4515 S LANGLEY AVE | Owned by City | - RM-5 - RT-4 - PD 33 - RM-5 - PO 13 - RM-5 - PO 13 - RM-5 - PO 14 - RM-5 - RM- | 4 GRAND BOULEVARD 4 GRAND BOULEVARD 4 GRAND BOULEVARD 4 GRAND BOULEVARD 4 OAKLAND 4 OAKLAND 4 GRAND BOULEVARD 4 GRAND BOULEVARD 4 GRAND BOULEVARD 4 OAKLAND 6 GRAND BOULEVARD 7 OAKLAND 7 OAKLAND 7 OAKLAND 7 OAKLAND 8 OAKLAND 8 OAKLAND 8 OAKLAND 9 OAKLAND 9 OAKLAND 9 OAKLAND 1 OAKLAND | Partially Verified - Unverified - Partially Verified - | 3/25/1983 - |
| 17-35-103-013-0000 20-03-219-013-0000 20-03-219-014-0000 20-03-219-014-0000 17-27-201-006-0000 20-03-219-013-025-0000 17-35-101-075-0000 20-03-219-025-0000 17-34-410-008-0000 20-03-219-025-0000 17-34-410-008-0000 20-03-404-00000 20-03-219-0000 20-10-219-03-0000 20-10-219-03-0000 20-10-219-03-0000 20-10-219-03-0000 20-10-219-03-0000 20-10-219-03-0000 20-10-219-03-0000 17-34-410-017-0000 20-03-03-05-0000 17-34-410-017-0000 20-03-03-0000 17-34-10-0000 20-03-03-0000 20-03-03-0000 20-03-03-0000 20-03-03-0000 20-03-03-0000 20-03-03-0000 20-03-03-0000 20-03-03-03-0000 20-03-03-03-0000 20-03-219-010-0000 20-03-219-010-0000 20-03-219-010-0000 20-03-219-010-0000 20-03-219-010-0000 20-03-219-010-0000 20-03-219-010-0000 20-03-219-010-0000 20-03-219-010-0000 20-03-219-010-0000 20-03-219-010-0000 20-03-219-010-0000 20-03-219-010-0000 | 868 E OAKWOOD BLVD 664 E 46TH ST 3923 S VINCENNES AVE 709 E BOWEN AVE 2301 S DR MARTIN LUTHER KING JR DR 4141 S DREXEL BLVD 3800 S LAKE PARK AVE 4644 S EVANS AVE 706 E 42ND ST 3615 S ELLIS AVE 638 E 44TH ST 3613 S ELLIS AVE 4823 S EVANS AVE 4833 S EVANS AVE 4850 S ST LAWRENCE AVE 4850 S ST LAWRENCE AVE 4811 S LANGLEY AVE 4720 S EVANS AVE 4720 S EVANS AVE 3637 S ELLIS AVE 4840 S S ST LAWRENCE AVE 4813 S LANGLEY AVE 4720 S EVANS AVE 758 E 37TH ST 3982 S ELLIS AVE 4847 S LANGLEY AVE 4517 S LAKE PARK AVE 758 E 37TH ST 3975 S CELLIS AVE 4847 S LANGLEY AVE 4517 S LAKE PARK AVE 705 E 40TH ST 3975 S DREXEL BLVD 4533 S EVANS AVE 4446 S UNIVERSITY AVE 4153 S LANGLEY AVE 4153 S LANGLEY AVE 4153 S LANGLEY AVE 4153 S LANGLEY AVE | Owned by City | - RM-5 - RT-4 - RM-5 - RM-5 - RM-5 - RM-5 - RM-5 - RM-5 - RT-4 - RM-5 - RT-4 - RM-5 - | 4 GRAND BOULEVARD 4 GRAND BOULEVARD 4 GRAND BOULEVARD 4 GRAND BOULEVARD 4 OAKLAND 4 OAKLAND 4 GRAND BOULEVARD 4 GRAND BOULEVARD 4 GRAND BOULEVARD 4 OAKLAND 3 DOUGLAS 5 GRAND BOULEVARD 4 GRAND BOULEVARD 6 GRAND BOULEVARD 7 GRAND BOULEVARD 9 GRAND BOULEVARD 1 GRAND BOULEVARD 1 GRAND BOULEVARD 1 GRAND BOULEVARD 2 GRAND BOULEVARD 3 OAKLAND 4 OAKLAND 4 OAKLAND 5 OAKLAND 5 OAKLAND 6 GRAND BOULEVARD 7 OAKLAND 7 OAKLAND 7 OAKLAND 8 GRAND BOULEVARD 9 OAKLAND 9 OAKLAND 9 GRAND BOULEVARD 9 OAKLAND | Partially Verified - Partially | 3/25/1983 - |
| 17-35-103-013-0000 20-03-419-037-0000 20-03-219-014-0000 17-27-201-006-0000 20-03-219-014-0000 17-37-201-006-0000 20-03-219-013-025-0000 17-35-101-075-0000 20-03-219-025-0000 17-34-410-008-0000 20-03-219-025-0000 17-34-410-007-0000 20-10-214-032-0000 20-10-214-032-0000 20-10-215-003-0000 20-10-215-003-0000 20-10-215-001-0000 17-34-410-017-0000 17-34-410-017-0000 17-34-410-017-0000 20-03-217-004-0000 20-03-215-004-0000 20-03-215-005-0000 20-03-215-005-0000 20-03-211-009-0000 20-03-211-009-0000 20-03-211-009-0000 20-03-211-009-0000 20-03-211-009-0000 20-03-225-011-0000 20-03-225-011-0000 20-03-225-011-0000 20-03-225-011-0000 20-03-225-011-0000 20-03-225-011-0000 20-03-217-033-0000 20-03-225-011-0000 20-03-225-011-0000 20-03-225-011-0000 20-03-217-033-0000 20-03-217-033-0000 20-03-217-033-0000 | 868 E OAKWOOD BLVD 664 E 46TH ST 3923 S VINCENNES AVE 709 E BOWEN AVE 2301 S DR MARTIN LUTHER KING JR DR 4141 S DREXEL BLVD 3800 S LAKE PARK AVE 4644 S EVANS AVE 706 E 42ND ST 3615 S ELLIS AVE 638 E 44TH ST 3613 S ELLIS AVE 2930 S ELLIS AVE 4823 S EVANS AVE 4823 S EVANS AVE 4823 S EVANS AVE 4850 S ST LAWRENCE AVE 4811 S LANGLEY AVE 4720 S EVANS AVE 309 S STATE ST 4304 S GREENWOOD AVE 3637 S ELLIS AVE 3713 S ELLIS AVE 4314 S EVANS AVE 728 E 37TH ST 3982 S ELLIS AVE 4715 S LANGELY AVE 4721 S EVANS AVE 4725 S EVANS AVE 4726 S EVANS AVE 4731 S ANGLEY AVE 4732 S EVANS AVE 4733 S EVANS AVE 4746 S UNIVERSITY AVE 4133 LANGLEY AVE 1030 E 41ST PL 4237 S CHAMPLAIN AVE 4926 S FORRESTUILLE AVE 4145 S VINCENNES AVE | Owned by City | - RM-5 - RT-4 - PD 33 - RM-5 - PO 11: - RM-5 - PO 5-2 - RM-5 - RM | 4 GRAND BOULEVARD 4 GRAND BOULEVARD 4 GRAND BOULEVARD 4 GRAND BOULEVARD 4 OAKLAND 4 OAKLAND 4 GRAND BOULEVARD 4 GRAND BOULEVARD 4 GRAND BOULEVARD 4 OAKLAND 3 4 DOUGLAS 4 GRAND BOULEVARD 4 GRAND BOULEVARD 6 GRAND BOULEVARD 6 GRAND BOULEVARD 7 GRAND BOULEVARD 8 GRAND BOULEVARD 9 GRAND BOULEVARD 9 GRAND BOULEVARD 1 GRAND BOULEVARD 1 GRAND BOULEVARD 1 GRAND BOULEVARD 2 GRAND BOULEVARD 3 GRAND BOULEVARD 4 GRAND BOULEVARD 4 GRAND BOULEVARD 5 GRAND BOULEVARD 6 GRAND BOULEVARD 7 OAKLAND 7 OAKLAND 8 GRAND BOULEVARD 9 OAKLAND 9 GRAND BOULEVARD 9 OAKLAND 9 GRAND BOULEVARD | Partially Verified - Partially | 3/25/1983 - |
| 17-35-103-013-0000 20-03-219-010-02-0000 20-03-219-014-0000 17-27-201-006-0000 20-03-219-014-0000 17-35-101-075-0000 20-03-219-013-0000 20-03-219-025-0000 17-34-410-008-0000 20-03-219-025-0000 17-34-410-008-0000 20-03-40-401-0000 17-27-409-067-0000 20-10-210-033-0000 20-10-213-006-0000 20-10-213-006-0000 20-10-213-006-0000 20-10-213-006-0000 20-10-213-006-0000 20-10-213-006-0000 20-10-213-006-0000 20-10-213-006-0000 20-10-213-006-0000 20-10-213-006-0000 20-10-213-006-0000 20-03-410-0000 20-03-410-0000 20-03-410-0000 20-03-219-0000 20-03-219-0000 20-03-219-0000 20-03-219-0000 20-03-219-0000 20-03-219-0000 20-03-219-010-0000 20-03-219-010-0000 20-03-219-010-0000 20-03-219-010-0000 20-03-219-010-0000 20-03-219-010-0000 20-03-219-010-0000 20-03-219-010-0000 20-03-219-010-0000 20-03-219-010-0000 20-03-217-034-0000 20-03-217-034-0000 20-03-217-034-0000 | 868 E OAKWOOD BLVD 664 E 46TH ST 3923 S VINCENNES AVE 709 E BOWEN AVE 2301 S DR MARTIN LUTHER KING JR DR 4141 S DREXEL BLVD 3800 S LAKE PARK AVE 4644 S EVANS AVE 706 E 42ND ST 3615 S ELLIS AVE 638 E 44TH ST 3613 S ELLIS AVE 2930 S ELLIS AVE 4823 S EVANS AVE 4153 S VINCENNES AVE 4850 S ST LAWRENCE AVE 4850 S ST LAWRENCE AVE 4811 S LANGLEY AVE 4720 S EVANS AVE 3637 S ELLIS AVE 4720 S EVANS AVE 4720 S EVANS AVE 4721 S EVANS AVE 4725 S EVANS AVE 4720 S EVANS AVE 4720 S EVANS AVE 4720 S EVANS AVE 4721 S ELLIS AVE 4841 S LANGLEY AVE 4725 S ELLIS AVE 4847 S LALIS AVE 4847 S LANGLEY AVE 4517 S LAKE PARK AVE 705 E 40TH ST 3975 S DREXEL BLVD 4533 S EVANS AVE 4446 S UNIVERSITY AVE 4153 S LANGLEY AVE | Owned by City | - RM-5 - RT-4 - RM-5 - RM-5 - RM-5 - RM-5 - RM-5 - RM-5 - RT-4 - RM-5 - RT-4 - RM-5 - | 4 GRAND BOULEVARD 4 GRAND BOULEVARD 4 GRAND BOULEVARD 4 GRAND BOULEVARD 4 OAKLAND 4 OAKLAND 4 GRAND BOULEVARD 4 GRAND BOULEVARD 4 GRAND BOULEVARD 4 OAKLAND 3 DOUGLAS 4 GRAND BOULEVARD 6 GRAND BOULEVARD 7 GRAND BOULEVARD 9 GRAND BOULEVARD 1 GRAND BOULEVARD 1 GRAND BOULEVARD 1 GRAND BOULEVARD 2 OAKLAND 4 OAKLAND 4 OAKLAND 5 OAKLAND 5 OAKLAND 6 GRAND BOULEVARD 7 OAKLAND 7 OAKLAND 7 OAKLAND 8 GRAND BOULEVARD 9 OAKLAND 9 OAKLAND 9 GRAND BOULEVARD 9 OAKLAND 9 | Partially Verified - Partially | 3/25/1983 - |
| 17-35-103-013-0000 20-03-219-016-20000 20-03-219-014-0000 17-27-201-006-0000 20-03-219-014-0000 17-35-101-075-0000 20-03-219-025-0000 17-35-101-075-0000 20-03-219-025-0000 17-34-410-008-0000 20-03-219-025-0000 17-34-410-007-0000 17-27-409-067-0000 20-10-210-033-0000 20-10-210-033-0000 20-10-210-033-0000 20-10-210-033-0000 20-10-210-033-0000 20-10-210-033-0000 20-10-210-033-0000 20-10-210-033-0000 20-10-210-033-0000 20-10-210-033-0000 20-10-213-005-0000 17-34-410-017-0000 20-03-305-020-0000 17-35-101-007-0000 20-03-211-009-0000 20-03-211-009-0000 20-03-219-010-0000 20-03-219-010-0000 20-03-219-010-0000 20-03-219-010-0000 20-03-219-010-0000 20-03-219-010-0000 20-03-219-010-0000 20-03-219-010-0000 20-03-219-010-0000 20-03-217-035-0000 20-03-217-035-0000 20-03-217-035-0000 20-03-217-035-0000 20-03-217-035-0000 20-03-217-035-0000 20-03-217-035-0000 20-03-217-035-0000 20-03-217-035-0000 | 868 E OAKWOOD BLVD 664 E 46TH ST 3923 S VINCENNES AVE 709 E BOWEN AVE 2301 S DR MARTIN LUTHER KING JR DR 4141 S DREXEL BLVD 3800 S LAKE PARK AVE 4644 S EVANS AVE 706 E 42ND ST 3615 S ELLIS AVE 638 E 44TH ST 3613 S ELLIS AVE 2930 S ELLIS AVE 4823 S EVANS AVE 4153 S VINCENNES AVE 4850 S ST LAWRENCE AVE 4850 S ST LAWRENCE AVE 4811 S LANGLEY AVE 4712 S EVANS AVE 4720 S EVANS AVE 4713 S ELLIS AVE 309 S STATE ST 3982 S ELLIS AVE 4314 S EVANS AVE 4314 S EVANS AVE 4314 S EVANS AVE 4315 S ELLIS AVE 4314 S EVANS AVE 4315 S ELLIS AVE 4314 S EVANS AVE 4315 S ELLIS AVE 4315 S EVANS AVE 4315 S ELLIS AVE 4315 S LAKELEY AVE 4517 S LAKE PARK AVE 705 E 40TH ST 3975 S DREXEL BLVD 4533 S EVANS AVE 4446 S UNIVERSITY AVE 1030 E 41ST PL 1237 S CHAMPLAIN AVE 4926 S FORRESTVILLE AVE 4145 S VINCENNES AVE 640 E 43RD ST 4000 S LAKE PARK AVE | Owned by City | - RM-5 - RT-4 - PD 33 - RM-5 - PO 13 - RM-5 - PO 13 - RM-5 | 4 GRAND BOULEVARD 4 GRAND BOULEVARD 4 GRAND BOULEVARD 4 OAKLAND 4 OAKLAND 4 GRAND BOULEVARD 4 OAKLAND 3 DOUGLAS 5 GRAND BOULEVARD 4 GRAND BOULEVARD 4 GRAND BOULEVARD 6 GRAND BOULEVARD 7 GRAND BOULEVARD 7 GRAND BOULEVARD 8 GRAND BOULEVARD 9 GRAND BOULEVARD 9 GRAND BOULEVARD 1 GRAND BOULEVARD 1 OAKLAND 1 OAKLAND 1 OAKLAND 1 OAKLAND 1 OAKLAND 1 OAKLAND 1 GRAND BOULEVARD 1 GRAND BOULEVARD 1 OAKLAND 1 OAKLAND 1 GRAND BOULEVARD 1 GRAND BOULEVARD 1 GRAND BOULEVARD 1 GRAND BOULEVARD 1 OAKLAND 1 GRAND BOULEVARD 1 OAKLAND 1 GRAND BOULEVARD 1 OAKLAND | Partially Verified - Partially | 3/25/1983 - |
| 17-35-103-013-0000 20-03-219-016-20000 20-03-219-014-0000 17-27-201-006-0000 20-03-219-014-0000 17-35-101-075-0000 20-03-219-035-0000 17-35-101-075-0000 20-03-219-025-0000 17-34-410-008-0000 20-03-219-025-0000 17-34-410-007-0000 17-27-409-067-0000 20-10-214-032-0000 20-10-214-032-0000 20-10-210-033-0000 20-10-210-033-0000 20-10-210-033-0000 20-10-210-033-0000 20-10-210-033-0000 20-10-210-033-0000 20-10-210-033-0000 20-10-210-033-0000 20-10-210-033-0000 20-10-210-033-0000 20-10-210-033-0000 20-03-215-004-0000 20-03-215-005-0000 20-03-215-005-0000 20-03-219-010-0000 20-03-219-010-0000 20-03-219-010-0000 20-03-219-010-0000 20-03-219-010-0000 20-03-217-035-0000 20-03-217-035-0000 20-03-217-035-0000 20-03-217-035-0000 20-03-217-035-0000 20-03-225-01000 20-03-217-035-0000 20-03-225-01000 20-03-225-0000 20-03-225-0000 20-03-217-035-0000 20-03-217-035-0000 20-03-225-0000 20-03-225-0000 20-03-225-0000 20-03-225-0000 20-03-225-0000 20-03-225-0000 20-03-225-0000 20-03-225-0000 20-03-225-0000 20-03-225-0000 20-03-225-0000 20-03-225-0000 20-03-225-0000 20-03-225-0000 20-03-225-0000 20-03-225-0000 20-03-225-0000 20-03-225-0000 20-03-225-0000 20-03-225-0000 20-03-225-0000 20-03-225-0000 20-03-225-0000 20-03-225-0000 20-03-225-0000 20-03-225-0000 20-03-225-0000 20-03-225-0000 20-03-225-0000 20-03-225-0000 20-03-225-0000 20-03-225-0000 20-03-225-0000 20-03-225-0000 20-03-225-0000 20-03-225-0000 20-03-225-0000 20-03-225-0000 20-03-225-0000 20-03-225-0000 20-03-225-0000 | 868 E OAKWOOD BLVD 664 E 46TH ST 3923 S VINCENNES AVE 709 E BOWEN AVE 2301 S DR MARTIN LUTHER KING JR DR 4141 S DREXEL BLVD 3800 S LAKE PARK AVE 4644 S EVANS AVE 706 E 42ND ST 3615 S ELLIS AVE 638 E 44TH ST 3613 S ELLIS AVE 2930 S ELLIS AVE 4823 S EVANS AVE 4153 S VINCENNES AVE 4850 S ST LAWRENCE AVE 4850 S ST LAWRENCE AVE 4811 S LANGLEY AVE 4720 S EVANS AVE 4720 S EVANS AVE 309 S STATE ST 3940 S S TERM STATE 395 S STATE ST 3982 S ELLIS AVE 4314 S EVANS AVE 4314 S EVANS AVE 4315 S LANGLEY AVE 4314 S EVANS AVE 4315 S S TARE ST 3982 S ELLIS AVE 4314 S EVANS AVE 4315 S LANGLEY AVE 4517 S LAKE PARK AVE 705 E 40TH ST 3975 S DREXEL BLVD 4533 S EVANS AVE 4446 S UNIVERSITY AVE 4133 S LANGLEY AVE 1030 E 41ST PL 4237 S CHAMPLAIN AVE 4926 S FORRESTVILLE AVE 4145 S VINCENNES AVE 640 E 43RD ST 4000 S LAKE PARK AVE 6410 S LANGLEY AVE | Owned by City | - RM-5 - RT-4 - PD 33 - RM-5 - PO 12 - RM-5 - PO 12 - RM-5 - RT-4 - RT-4 - RM-5 - RT-4 - RM-5 - RT-4 - RT-5 - RT-4 - RT-5 - RT-4 - RT-5 - RT-4 - RT-4 - RT-5 - RT-4 - RT-4 - RT-4 - RT-5 - RT-5 - RT-6 - RT-7 | 4 GRAND BOULEVARD 4 GRAND BOULEVARD 4 GRAND BOULEVARD 4 GRAND BOULEVARD 4 OAKLAND 4 OAKLAND 4 GRAND BOULEVARD 4 GRAND BOULEVARD 6 GRAND BOULEVARD 6 GRAND BOULEVARD 7 GRAND BOULEVARD 8 GRAND BOULEVARD 9 GRAND BOULEVARD 9 GRAND BOULEVARD 9 GRAND BOULEVARD 1 GRAND BOULEVARD 1 GRAND BOULEVARD 1 GRAND BOULEVARD 1 GRAND BOULEVARD 2 GRAND BOULEVARD 3 GRAND BOULEVARD 4 GRAND BOULEVARD 5 GRAND BOULEVARD 6 GRAND BOULEVARD 7 GRAND BOULEVARD 8 GRAND BOULEVARD 9 GRAND BOULEVARD | Partially Verified - Partially | 3/25/1983 - |
| 17-35-103-013-0000 20-03-219-016-2000 20-03-219-014-0000 17-27-201-006-0000 20-03-219-014-0000 17-37-201-006-0000 20-03-219-014-0000 20-03-219-025-0000 17-34-31-01-075-0000 20-03-219-025-0000 17-34-410-008-0000 20-03-219-025-0000 20-10-214-032-0000 20-10-214-032-0000 20-10-210-033-0000 20-10-210-033-0000 20-10-215-001-0000 20-10-215-001-0000 21-34-34-10-0000 20-03-217-004-0000 20-03-217-004-0000 20-03-215-001-0000 17-34-410-017-0000 20-03-013-038-0000 17-35-101-007-0000 20-10-213-018-0000 20-03-211-019-0000 20-03-211-019-0000 20-03-211-019-0000 20-03-211-011-0000 20-03-225-014-0000 20-03-225-014-0000 20-03-225-014-0000 20-03-217-034-0000 20-03-217-034-0000 20-03-217-034-0000 20-03-217-034-0000 20-03-217-034-0000 20-03-217-034-0000 20-03-217-034-0000 20-03-217-034-0000 20-03-219-010-0000 20-03-219-010-0000 20-03-210-0000 20-03-210-0000 20-03-210-0000 20-03-210-0000 20-03-210-0000 20-03-210-0000 20-03-210-0000 20-03-210-0000 20-03-210-0000 20-03-210-0000 20-03-210-0000 20-03-210-0000 20-03-210-0000 20-03-210-0000 20-03-210-0000 20-03-210-0000 20-03-210-0000 20-03-210-0000 | 868 E OAKWOOD BLVD 664 E 46TH ST 3923 S VINCENNES AVE 709 E BOWEN AVE 2301 S DR MARTIN LUTHER KING JR DR 4141 S DREXEL BLVD 3800 S LAKE PARK AVE 4644 S EVANS AVE 706 E 42ND ST 3615 S ELLIS AVE 638 E 44TH ST 3613 S ELLIS AVE 2930 S ELLIS AVE 4823 S EVANS AVE 4823 S EVANS AVE 4823 S EVANS AVE 4823 S EVANS AVE 4850 S ST LAWRENCE AVE 4811 S LANGLEY AVE 4871 S EVANS AVE 309 S STATE ST 4304 S GREENWOOD AVE 3637 S ELLIS AVE 3713 S ELLIS AVE 3713 S ELLIS AVE 4314 S EVANS AVE 758 E 37TH ST 3982 S ELLIS AVE 4517 S LANGLEY AVE 4517 S LANGLEY AVE 4517 S LANGLEY AVE 4518 S ANS AVE 1039 S S TEAS B S AVE 1031 S ELLIS AVE 4145 S VINCENNES AVE 4465 LINIVERSITY AVE 4153 S LANGLEY AVE 4153 S LANGLEY AVE 4163 S LANGLEY AVE 4163 S LANGLEY AVE 4163 S LANGLEY AVE 4164 S UNIVERSITY AVE 4165 S VINCENNES AVE 640 E 43RD ST 6400 S LANGLEY AVE 6610 S LANGLEY AVE 6610 S LANGLEY AVE 6610 S LANGLEY AVE | Owned by City | - RM-5 - RT-4 - P33-3 - RM-5 - P05-2 - RM-5 | 4 GRAND BOULEVARD 4 GRAND BOULEVARD 4 GRAND BOULEVARD 4 GRAND BOULEVARD 4 OAKLAND 4 OAKLAND 4 GRAND BOULEVARD 4 GRAND BOULEVARD 4 GRAND BOULEVARD 4 OAKLAND 3 DOUGLAS 4 GRAND BOULEVARD 4 GRAND BOULEVARD 6 GRAND BOULEVARD 6 GRAND BOULEVARD 7 GRAND BOULEVARD 8 GRAND BOULEVARD 9 GRAND BOULEVARD 9 GRAND BOULEVARD 1 GRAND BOULEVARD 1 GRAND BOULEVARD 1 GRAND BOULEVARD 2 GRAND BOULEVARD 3 GRAND BOULEVARD 4 GRAND BOULEVARD 5 GRAND BOULEVARD 6 GRAND BOULEVARD 7 OAKLAND 7 OAKLAND 7 OAKLAND 8 GRAND BOULEVARD 9 OAKLAND 9 GRAND BOULEVARD 9 OAKLAND 9 GRAND BOULEVARD 9 OAKLAND | Partially Verified - Partially | 3/25/1983 - |
| 17-35-103-013-0000 20-03-219-014-0000 20-03-219-014-0000 17-27-201-006-0000 20-03-219-014-0000 17-35-101-075-0000 20-03-219-013-0000 20-03-219-025-0000 17-34-410-008-0000 20-03-219-025-0000 17-34-410-008-0000 20-03-40-041-0000 20-10-21-032-0000 20-10-21-032-0000 20-10-21-033-0000 20-10-21-033-0000 20-10-21-033-0000 20-10-21-033-0000 20-10-21-033-0000 20-10-21-008-0000 20-10-205-021-0000 17-34-410-017-0000 20-03-31-01-007-0000 20-03-31-01-007-0000 20-03-31-01-007-0000 20-03-31-01-007-0000 20-03-21-011-0000 20-03-21-011-0000 20-03-21-011-0000 20-03-21-011-0000 20-03-21-011-0000 20-03-21-011-0000 20-03-21-011-0000 20-03-21-011-0000 20-03-21-011-0000 20-03-21-011-0000 20-03-21-011-0000 20-03-21-011-0000 20-03-21-011-0000 20-03-21-011-0000 20-03-21-011-0000 20-03-21-011-0000 20-03-21-011-0000 20-03-21-011-0000 20-03-21-011-0000 20-03-21-011-0000 20-03-21-011-0000 20-03-21-011-0000 20-03-21-011-0000 20-03-21-011-0000 20-03-21-011-0000 20-03-21-011-0000 20-03-21-011-0000 20-03-21-011-0000 20-03-21-011-0000 20-03-21-011-0000 20-03-21-011-0000 20-03-21-011-0000 20-03-21-011-0000 | 868 E OAKWOOD BLVD 664 E 46TH ST 3923 S VINCENNES AVE 709 E BOWEN AVE 2301 S DR MARTIN LUTHER KING JR DR 4141 S DREXEL BLVD 3800 S LAKE PARK AVE 4644 S EVANS AVE 706 E 42ND ST 3615 S ELLIS AVE 638 E 44TH ST 3613 S ELLIS AVE 2930 S ELLIS AVE 4823 S EVANS AVE 4153 S VINCENNES AVE 4850 S ST LAWRENCE AVE 4811 S LANGLEY AVE 4720 S EVANS AVE 4720 S EVANS AVE 4314 S EVANS AVE 4721 S EVANS AVE 4722 S ELLIS AVE 4723 S EVANS AVE 4724 S EVANS AVE 4725 E EVANS AVE 4726 S EVANS AVE 473 S LANGLEY AVE 473 S CHAMPLAIN AVE 4736 S FORRESTYNILE AVE 4746 S UNIVENSEN AVE 4610 S LANGLEY AVE 4731 S LANGLEY AVE | Owned by City | - RM-5 - RT-4 - PD 33 - RM-5 - RM-5 - RM-5 - RM-5 - RM-5 - RT-4 - RM-5 - RT-4 - RM-5 - PO 13 - RM-5 - RT-4 - RM-5 | 4 GRAND BOULEVARD 4 GRAND BOULEVARD 4 GRAND BOULEVARD 4 GRAND BOULEVARD 4 OAKLAND 4 OAKLAND 4 GRAND BOULEVARD 4 GRAND BOULEVARD 4 GRAND BOULEVARD 4 GRAND BOULEVARD 4 OAKLAND 3 DOUGLAS 5 GRAND BOULEVARD 4 GRAND BOULEVARD 4 GRAND BOULEVARD 6 GRAND BOULEVARD 7 GRAND BOULEVARD 7 GRAND BOULEVARD 8 GRAND BOULEVARD 9 GRAND BOULEVARD 9 GRAND BOULEVARD 1 OAKLAND 1 GRAND BOULEVARD 1 GRAND BOULEVARD 1 OAKLAND 1 GRAND BOULEVARD 2 GRAND BOULEVARD 2 GRAND BOULEVARD 3 GRAND BOULEVARD 4 GRAND BOULEVARD 4 GRAND BOULEVARD 5 GRAND BOULEVARD 5 GRAND BOULEVARD 6 GRAND BOULEVARD 7 GRAND BOULEVARD 7 GRAND BOULEVARD 8 GRAND BOULEVARD 9 GRAND BOULEVARD | Partially Verified - Partially | 3/25/1983 - |
| 17-35-103-013-0000 20-03-219-016-20000 20-03-219-014-0000 17-27-201-006-0000 20-03-219-014-0000 17-35-101-075-0000 20-03-219-035-0000 17-35-101-075-0000 20-03-219-025-0000 17-34-410-008-0000 20-03-219-025-0000 17-34-410-007-0000 20-10-214-032-0000 20-10-214-032-0000 20-10-210-033-0000 20-10-210-033-0000 20-10-210-033-0000 20-10-210-033-0000 20-10-210-033-0000 20-10-210-033-0000 20-10-210-033-0000 20-10-210-033-0000 20-10-210-033-0000 20-10-210-033-0000 20-10-210-033-0000 20-10-310-0000 20-03-311-00000 20-03-211-001-0000 20-03-211-001-0000 20-03-211-001-0000 20-03-211-001-0000 20-03-211-001-0000 20-03-211-001-0000 20-03-211-001-0000 20-03-211-001-0000 20-03-211-001-0000 20-03-211-001-0000 20-03-211-001-0000 20-03-211-001-0000 20-03-211-001-0000 20-03-211-011-0000 20-03-211-011-0000 20-03-211-011-0000 20-03-211-011-0000 20-03-211-011-0000 20-03-211-011-0000 20-03-211-011-0000 20-03-211-011-0000 20-03-211-011-0000 20-03-211-011-0000 20-03-211-011-0000 20-03-211-011-0000 20-03-211-011-0000 20-03-211-011-0000 20-03-211-011-0000 20-03-211-011-0000 20-03-211-011-0000 20-03-211-011-0000 20-03-211-011-0000 20-03-211-011-0000 20-03-211-011-0000 20-03-211-011-0000 20-03-211-011-0000 20-03-211-011-0000 20-03-211-011-0000 20-03-211-011-0000 20-03-211-011-0000 20-03-211-011-0000 | 868 E OAKWOOD BLVD 664 E 46TH ST 3923 S VINCENNES AVE 709 E BOWEN AVE 2301 S DR MARTIN LUTHER KING JR DR 4141 S DREXEL BLVD 3800 S LAKE PARK AVE 4644 S EVANS AVE 706 E 42ND ST 3615 S ELLIS AVE 638 E 44TH ST 3613 S ELLIS AVE 2930 S ELLIS AVE 4823 S EVANS AVE 4153 S VINCENNES AVE 4850 S ST LAWRENCE AVE 4811 S LANGLEY AVE 4720 S EVANS AVE 309 S STATE ST 3043 S ERLIS AVE 304 S GREENWOOD AVE 3637 S ELLIS AVE 4314 S EVANS AVE 4314 S EVANS AVE 4314 S EVANS AVE 4315 S LANGLEY AVE 4314 S EVANS AVE 4315 S LANGLEY AVE 4314 S EVANS AVE 4315 S LANGLEY AVE 4315 S LANGLEY AVE 4315 S LANGLEY AVE 4315 S LANGLEY AVE 4517 S LAKE PARK AVE 705 E 40TH ST 3982 S ELLIS AVE 4415 S LANGLEY AVE 4415 S LANGLEY AVE 4515 S LANGLEY AVE 4133 S EVANS AVE 4446 S UNIVERSITY AVE 4136 S CHANGLEY AVE 4137 S CHAMPLAIN AVE 4926 S FORRESTVILLE AVE 4145 S VINCENNES AVE 6400 E 41ST PL 4237 S CHAMPLAIN AVE 4926 S FORRESTVILLE AVE 4145 S VINCENNES AVE 6410 S LANGLEY AVE 4610 S LANGLEY AVE 4618 S EVANS AVE | Owned by City | - RM-5 - RT-4 - PD 33 - RM-5 - PD 11: - RM-5 - POS-2 - RM-5 - RT-4 - RT- | 4 GRAND BOULEVARD 4 GRAND BOULEVARD 4 GRAND BOULEVARD 4 GRAND BOULEVARD 4 OAKLAND 4 OAKLAND 4 GRAND BOULEVARD 4 GRAND BOULEVARD 4 OAKLAND 6 GRAND BOULEVARD 6 GRAND BOULEVARD 7 GRAND BOULEVARD 8 GRAND BOULEVARD 9 GRAND BOULEVARD 9 GRAND BOULEVARD 1 GRAND BOULEVARD 1 GRAND BOULEVARD 1 GRAND BOULEVARD 1 GRAND BOULEVARD 2 GRAND BOULEVARD 3 GRAND BOULEVARD 4 GRAND BOULEVARD 5 GRAND BOULEVARD 6 GRAND BOULEVARD 7 GRAND BOULEVARD 8 GRAND BOULEVARD 9 GRAND BOULEVARD | Partially Verified - Partially | 3/25/1983 - |
| 17-35-103-013-0000 20-03-219-014-0000 20-03-219-014-0000 17-27-201-006-0000 20-03-219-014-0000 17-35-101-075-0000 20-03-219-013-0000 20-03-219-025-0000 17-34-410-008-0000 20-03-219-025-0000 17-34-410-008-0000 20-03-40-041-0000 20-10-21-032-0000 20-10-21-032-0000 20-10-21-033-0000 20-10-21-033-0000 20-10-21-033-0000 20-10-21-033-0000 20-10-21-033-0000 20-10-21-008-0000 20-10-205-021-0000 17-34-410-017-0000 20-03-31-01-007-0000 20-03-31-01-007-0000 20-03-31-01-007-0000 20-03-31-01-007-0000 20-03-21-011-0000 20-03-21-011-0000 20-03-21-011-0000 20-03-21-011-0000 20-03-21-011-0000 20-03-21-011-0000 20-03-21-011-0000 20-03-21-011-0000 20-03-21-011-0000 20-03-21-011-0000 20-03-21-011-0000 20-03-21-011-0000 20-03-21-011-0000 20-03-21-011-0000 20-03-21-011-0000 20-03-21-011-0000 20-03-21-011-0000 20-03-21-011-0000 20-03-21-011-0000 20-03-21-011-0000 20-03-21-011-0000 20-03-21-011-0000 20-03-21-011-0000 20-03-21-011-0000 20-03-21-011-0000 20-03-21-011-0000 20-03-21-011-0000 20-03-21-011-0000 20-03-21-011-0000 20-03-21-011-0000 20-03-21-011-0000 20-03-21-011-0000 20-03-21-011-0000 | 868 E OAKWOOD BLVD 664 E 46TH ST 3923 S VINCENNES AVE 709 E BOWEN AVE 2301 S DR MARTIN LUTHER KING JR DR 4141 S DREXEL BLVD 3800 S LAKE PARK AVE 4644 S EVANS AVE 706 E 42ND ST 3615 S ELLIS AVE 638 E 44TH ST 3613 S ELLIS AVE 2930 S ELLIS AVE 4823 S EVANS AVE 4153 S VINCENNES AVE 4850 S ST LAWRENCE AVE 4811 S LANGLEY AVE 4720 S EVANS AVE 4720 S EVANS AVE 4314 S EVANS AVE 4721 S EVANS AVE 4722 S ELLIS AVE 4723 S EVANS AVE 4724 S EVANS AVE 4725 E EVANS AVE 4726 S EVANS AVE 473 S LANGLEY AVE 473 S CHAMPLAIN AVE 4736 S FORRESTYNILE AVE 4746 S UNIVENSEN AVE 4610 S LANGLEY AVE 4731 S LANGLEY AVE | Owned by City | - RM-5 - RT-4 - PD 33 - RM-5 - RM-5 - RM-5 - RM-5 - RM-5 - RT-4 - RM-5 - RT-4 - RM-5 - PO 13 - RM-5 - RT-4 - RM-5 | 4 GRAND BOULEVARD 4 GRAND BOULEVARD 4 GRAND BOULEVARD 4 GRAND BOULEVARD 4 OAKLAND 4 OAKLAND 4 GRAND BOULEVARD 4 GRAND BOULEVARD 4 GRAND BOULEVARD 4 GRAND BOULEVARD 4 OAKLAND 3 DOUGLAS 5 GRAND BOULEVARD 4 GRAND BOULEVARD 4 GRAND BOULEVARD 6 GRAND BOULEVARD 7 GRAND BOULEVARD 7 GRAND BOULEVARD 8 GRAND BOULEVARD 9 GRAND BOULEVARD 9 GRAND BOULEVARD 1 OAKLAND 1 GRAND BOULEVARD 1 GRAND BOULEVARD 1 OAKLAND 1 GRAND BOULEVARD 2 GRAND BOULEVARD 2 GRAND BOULEVARD 3 GRAND BOULEVARD 4 GRAND BOULEVARD 4 GRAND BOULEVARD 5 GRAND BOULEVARD 5 GRAND BOULEVARD 6 GRAND BOULEVARD 7 GRAND BOULEVARD 7 GRAND BOULEVARD 8 GRAND BOULEVARD 9 GRAND BOULEVARD | Partially Verified - | 3/25/1983 - |

| 20-03-419-051-0000 | 4542 S EVANS AVE | Owned by City - | RT-4 | 4 GRAND BOULEVARD | Partially Verified | - | - |
|-------------------------------------------------------------------------------------------------------------------------------------------------------------------------------------------------------------------------------------------------------------------------------------------------------------------------------------------------------------------------------------------------------------------------------------------------------------------------------------------------------------------------------------------------------------------------------------------------------------------------------------------------------------------------------------------------------------------------------------------------------------------------------------------------------------------------------------------------------------------------------------------------------------------------------------------------------------------------------------------------------------------------------------------------------------------------------------------------------------------------------------------------------------------------------------------------------------------------------------------------------------------------------------------------------------------------------------------------------------------------------------------------------------------------------------------------------------------------------------------------------------------------------------------------------------------------------------------------------------------------------------------------------------------------------------------------------------------------------------------------------------------------------------------------------------------------------------------------------------------------------------------------------------------------------------------------------------------------------------------------------------------------------------------------------------------------------------------------------------------------------|--------------------------------------------------------------------------------------------------------------------------------------------------------------------------------------------------------------------------------------------------------------------------------------------------------------------------------------------------------------------------------------------------------------------------------------------------------------------------------------------------------------------------------------------------------------------------------------------------------------------------------------------------------------------------------------------------------------------------------------------------------------------------------------------------------------------------------------------------------------------------------------------------------------------------------------------------------------------------------------------------------------------------------------------------------------------------------------------------------------------------------------------------------------------------------------------------------------------------------------------------------------------------------------------------------------------------------------------------------------------------------------------------------------------------------------------------------------------------------------------------------------------------------------------------------------------------------------------------------------------------------------------------------------------------------------------------------------------------------------------------------------------------------------------------------------------------------------------------------------------------------------------------------------------------------------------------------------------------------------------------------------------------------------------------------------------------------------------------------------------------------|-----------------------------------------------------------------------------------------------------------------------------------------------------------------------------------------------------------------------------------------------------------------------------------------------------------------------------------------------------------------------------------------------------------------------------------------------------------------------------------------------------------------------------------------------------------------------------------------------------------------------------------------------------------------------------------------------------------------------------------------------------------------------------------------------------------------------------------------------------------------------------------------------------------------------------------------------------------------------------------------------------------------------------------------------------------------------------------------------------------------------------------------------------------------------------------------------------------------------------------------------------------------------------------------------------------------------------------------|----------------------------------------------------------------------------------------------------------------------------------------------------------------------------------------------------------------------------------------------------------------------------------------------------------------------------------------------------------------------------|--------------------------------------------------------------------------------------------------------------------------------------------------------------------------------------------------------------------------------------------------------------------------------------------------------------------------------------------------------------------------------------------------------------------------------------------------------------------------------------------------------------------------------------------------------------------------------------------------------------------------------------------------------------------------------------------------------------------------------------------------------------------------------------------------------------------------------------------------------------------------------------------------------------------------------------------------------------------------------------------------------------------------------------------------------------------------------------------------------------------------------------------------------------------------------------------------------------------------------------------------------------------------------------------------------------------------------------------------------------------------------------------------------------------------------------------------------------------------------------------------------------------------------------------------------------------------------------------------------------------------------------------------------------------------------------------------------------------------------------------------------------------------------------------------------------------------------------------------------------------------------------------------------------------------------------------------------------------------------------------------------------------------------------------------------------------------------------------------------------------------------|--------------------------------------------------------------------------------------------------------------------------------------------------------------------------------------------------------------------------------------------------------------------------------------------------------------------------------------------------------------------------------------------------------------------------------------------------------------------------------------------------------------------------------------------------------------------------------------------------------------------------------------------------------------------------------------------------------------------------------------------------------------------------------------------------------------------------------------------------------------------------------------------------------------------------------------------------------------------------------------------------------------------------------------------|----------------------------|-------------------------------------------------------------------------------------------------------------------------------------------------------------------------------------------------------------|
| 20-03-425-024-0000 20-03-405-012-0000 | 4636 S CHAMPLAIN AVE 4333 S LANGLEY AVE | Owned by City - Owned by City - | RT-4 RT-4 | 4 GRAND BOULEVARD 4 GRAND BOULEVARD | Partially Verified Partially Verified | - | - |
| 20-03-427-004-0000 | 4611 S LANGLEY AVE | Owned by City - | RT-4 | 4 GRAND BOULEVARD | Partially Verified | - | - |
| 20-23-224-005-0000 | 1363 E MARQUETTE RD | Owned by City - | RT-4 | 5 WOODLAWN | Unverified | _ | _ |
| 20-23-412-023-0000 | 6947 S DORCHESTER AVE | Owned by City - | RT-4 | 5 SOUTH SHORE | Unverified | - | - |
| 20-23-217-020-0000 | 1536 E 65TH ST | Owned by City - | PD 894 | 5 WOODLAWN | Partially Verified | 11/21/1892 | - |
| 20-23-204-005-0000 | 6407 S BLACKSTONE AVE | Owned by City - | PD 894 | 5 WOODLAWN | Verified | | 10/22/1979 - |
| 20-23-226-003-0000 | 1513 E MARQUETTE RD | Owned by City - | RM-5 | 5 WOODLAWN | Verified | | 12/17/1996 - |
| 20-23-226-019-0000 | 1521 E 66TH PL | Owned by City - | RM-5 | 5 WOODLAWN | Verified | | 3/2/1977 - |
| 20-23-204-008-0000 | 6413 S BLACKSTONE AVE | Owned by City - | PD 894 | 5 WOODLAWN | Verified | | 8/14/1978 - |
| 20-23-220-021-0000 | 1430 E MARQUETTE RD | Owned by City - | RM-5 | 5 WOODLAWN | Unverified | - | - |
| 20-23-412-021-0000 | 6943 S DORCHESTER AVE | Owned by City - | RT-4 | 5 SOUTH SHORE | Unverified | - | - |
| 20-24-424-022-0000 | 7038 S PAXTON AVE | Owned by City - | RM-5 | 5 SOUTH SHORE | Unverified | - | - |
| 20-23-407-001-0000 | 6801 S DANTE AVE | Owned by City - | RT-4 | 5 SOUTH SHORE | Unverified | - | - |
| 20-24-428-006-0000 | 2216 E 71ST ST | Owned by City - | B1-3 | 5 SOUTH SHORE | Unverified | - | - |
| 20-23-225-005-0000 | 1421 E MARQUETTE RD | Owned by City - | RM-5 | 5 WOODLAWN | Unverified | - | - |
| 20-23-226-022-0000 | 1527 E 66TH PL | Owned by City - | RM-5 | 5 WOODLAWN | Unverified | - | - |
| 20-26-120-026-0000 | 7339 S SOUTH CHICAGO AVE | Owned by City - | B3-2 | 5 GREATER GRAND CROSSING | Unverified | - | - |
| 20-23-125-010-0000 20-23-415-007-0000 | 6651 S GREENWOOD AVE 1510 E 69TH PL | Owned by City - Owned by City - | RM-5 RT-4 | 5 WOODLAWN 5 SOUTH SHORE | Unverified Unverified | - | - |
| 20-23-417-008-0000 | 1469 E 69TH PL | Owned by City - | RT-4 | 5 SOUTH SHORE | Unverified | - | - |
| 20-23-418-004-0000 | 1515 E 69TH PL | Owned by City - | RT-4 | 5 SOUTH SHORE | Unverified | - | |
| 20-23-423-034-0000 | 7046 S HARPER AVE | Owned by City - | RT-4 | 5 SOUTH SHORE | Unverified | - | _ |
| 20-24-316-062-0000 | 6941 S STONY ISLAND AVE | Owned by City - | C1-2 | 5 SOUTH SHORE | Verified | | 3/30/2001 - |
| 20-26-412-010-0000 | 7653 S SOUTH CHICAGO AVE | Owned by City - | C1-2 | 5 SOUTH SHORE | Verified | | 3/16/1995 - |
| 20-23-405-012-0000 | 1500 E 68TH ST | Owned by City - | RM-5 | 5 SOUTH SHORE | Verified | | 6/24/1997 - |
| 20-23-116-014-0000 | 6506 S GREENWOOD AVE | Owned by City - | RT-4 | 5 WOODLAWN | Unverified | - | - |
| 20-23-412-026-0000 | 6955 S DORCHESTER AVE | Owned by City - | RT-4 | 5 SOUTH SHORE | Unverified | - | - |
| 20-23-412-022-0000 | 6945 S DORCHESTER AVE | Owned by City - | RT-4 | 5 SOUTH SHORE | Unverified | - | - |
| 20-23-412-024-0000 | 6951 S DORCHESTER AVE | Owned by City - | RT-4 | 5 SOUTH SHORE | Unverified | - | - |
| 20-24-324-026-0000 | 1656 E 71ST ST | Owned by City - | C2-2 | 5 SOUTH SHORE | Unverified | - | - |
| 20-23-225-010-0000 | 1400 E 66TH PL | Owned by City - | RM-5 | 5 WOODLAWN | Unverified | - | - |
| 20-11-419-041-0000 | 5330 S LAKE PARK AVE | Owned by City - | B3-3 | 5 HYDE PARK | Unverified | - | - |
| 20-23-416-026-0000 | 1426 E 70TH ST | Owned by City - | RT-4 | 5 SOUTH SHORE | Unverified | - | - |
| 20-23-420-016-0000 | 7053 S KIMBARK AVE | Owned by City - | RS-3 | 5 GREATER GRAND CROSSING | Unverified | - | - |
| 20-23-421-007-0000 | 7016 S DORCHESTER AVE | Owned by City - | RT-4 | 5 SOUTH SHORE | Unverified | - | - |
| 20-23-424-006-0000 | 7015 S HARPER AVE | Owned by City - | RT-4 | 5 SOUTH SHORE | Unverified | - | - |
| 20-26-102-028-0000 | 7122 S ELLIS AVE | Owned by City - | RS-3 | 5 GREATER GRAND CROSSING | Unverified | - | 40/25/4006 |
| 20-23-219-015-0000 20-24-423-018-0000 | 1510 E 65TH PL | Owned by City - | RM-5 RM-5 | 5 WOODLAWN | Verified | | 10/25/1996 - |
| 20-24-423-018-0000 | 7021 S MERRILL AVE 1341 E 75TH ST | Owned by City - Owned by City - | B3-2 | 5 SOUTH SHORE | Verified Partially Verified | | 1/29/1982 - 9/2/1970 - |
| 20-23-408-020-0000 | 6840 S STONY ISLAND AVE | | B3-2 B3-3 | 5 SOUTH SHORE 5 SOUTH SHORE | Verified | | 9/1/2009 - |
| 20-23-401-015-0000 | 6746 S DORCHESTER AVE | Owned by City - Owned by City - | RT-4 | 5 SOUTH SHORE | Unverified | _ | 3/1/2003 - |
| 20-23-401-013-0000 | 6846 S STONY ISLAND AVE | Owned by City - | B3-3 | 5 SOUTH SHORE | Unverified | _ | _ |
| 20-23-414-002-0000 | 1447 E 69TH ST | Owned by City - | RT-4 | 5 SOUTH SHORE | Unverified | - | _ |
| 20-23-124-016-0000 | 6616 S GREENWOOD AVE | Owned by City - | RM-5 | 5 WOODLAWN | Unverified | _ | _ |
| 20-23-217-022-0000 | 6406 S STONY ISLAND AVE | Owned by City - | B3-5 | 5 WOODLAWN | Verified | | 7/29/1999 - |
| 20-23-412-017-0000 | 6927 S DORCHESTER AVE | Owned by City - | RT-4 | 5 SOUTH SHORE | Unverified | - | - |
| | | | | | | | 0/4/2000 |
| 20-23-408-019-0000 | 6830 S STONY ISLAND AVE | Owned by City - | B3-3 | 5 SOUTH SHORE | Verified | | 9/1/2009 - |
| 20-23-408-019-0000 20-15-104-008-0000 | 6830 S STONY ISLAND AVE 5500 S UNIVERSITY AVE | Owned by City - Owned by City - | B3-3 PD 43 | 5 SOUTH SHORE 5 HYDE PARK | Verified Verified | | 9/25/1996 - |
| | | | | | | | |
| 20-15-104-008-0000 | 5500 S UNIVERSITY AVE | Owned by City - | PD 43 | 5 HYDE PARK | Verified | | 9/25/1996 - |
| 20-15-104-008-0000 20-23-413-014-0000 | 5500 S UNIVERSITY AVE 1429 E 69TH ST | Owned by City - Owned by City - | PD 43 RT-4 | 5 HYDE PARK 5 SOUTH SHORE | Verified Verified | - | 9/25/1996 - 4/17/1985 - |
| 20-15-104-008-0000 20-23-413-014-0000 20-23-226-021-0000 | 5500 S UNIVERSITY AVE 1429 E 69TH ST 1525 E 66TH PL | Owned by City - Owned by City - Owned by City - | PD 43 RT-4 RM-5 | 5 HYDE PARK 5 SOUTH SHORE 5 WOODLAWN | Verified Verified Partially Verified | - | 9/25/1996 - 4/17/1985 - |
| 20-15-104-008-0000 20-23-413-014-0000 20-23-226-021-0000 20-23-220-018-0000 20-26-102-039-0000 20-26-102-040-0000 | 5500 S UNIVERSITY AVE 1429 E 69TH ST 1525 E 66TH PL 1420 E MARQUETTE RD 7152 S ELLIS AVE 7154 S ELLIS AVE | Owned by City - | PD 43 RT-4 RM-5 RM-5 RS-3 RS-3 | 5 HYDE PARK 5 SOUTH SHORE 5 WOODLAWN 5 WOODLAWN 5 GREATER GRAND CROSSING 5 GREATER GRAND CROSSING | Verified Verified Partially Verified Unverified Unverified Unverified | - - - | 9/25/1996 - 4/17/1985 - |
| 20-15-104-008-0000 20-23-413-014-0000 20-23-226-021-0000 20-23-220-018-0000 20-26-102-039-0000 20-26-102-040-0000 20-23-414-003-0000 | 5500 S UNIVERSITY AVE 1429 E 69TH 5T 1525 E 66TH PL 1420 E MARQUETTE RD 7152 S ELLIS AVE 7154 S ELLIS AVE 1449 E 69TH ST | Owned by City - | PD 43 RT-4 RM-5 RM-5 RS-3 RS-3 RT-4 | 5 HYDE PARK 5 SOUTH SHORE 5 WOODLAWN 5 WOODLAWN 6 GREATER GRAND CROSSING 6 GREATER GRAND CROSSING 5 SOUTH SHORE | Verified Verified Partially Verified Unverified Unverified Unverified Unverified Unverified | - - - - | 9/25/1996 - 4/17/1985 - |
| 20-15-104-008-0000 20-23-413-014-0000 20-23-226-021-0000 20-26-102-039-0000 20-26-102-040-0000 20-23-414-003-0000 20-23-227-003-0000 | 5500 S UNIVERSITY AVE 1429 E 69TH ST 1525 E 66TH PL 1420 E MARQUETTE RD 7152 S ELLIS AVE 7154 S ELLIS AVE 1449 E 69TH ST 1408 E 66TH PL | Owned by City - | PD 43 RT-4 RM-5 RM-5 RS-3 RS-3 RT-4 RM-5 | 5 HYDE PARK 5 SOUTH SHORE 5 WOODLAWN 5 WOODLAWN 5 GREATER GRAND CROSSING 5 GREATER GRAND CROSSING 5 SOUTH SHORE 5 WOODLAWN | Verified Verified Partially Verified Unverified Unverified Unverified Unverified Unverified | - - - - | 9/25/1996 - 4/17/1985 - |
| 20-15-104-008-0000 20-23-413-0114-0000 20-23-226-021-0000 20-23-220-018-0000 20-26-102-039-0000 20-26-102-040-0000 20-23-414-003-0000 20-23-227-003-0000 20-26-401-019-0000 | 5500 S UNIVERSITY AVE 1429 E 69TH ST 1525 E 66TH PL 1420 E MARQUETTE RD 7152 S ELLIS AVE 7154 S ELLIS AVE 1449 E 69TH ST 1408 E 66TH PL 1310 E 76TH ST | Owned by City - | PD 43 RT-4 RM-5 RM-5 RS-3 RS-3 RT-4 RM-5 PD 984 | 5 HYDE PARK 5 SOUTH SHORE 5 WOODLAWN 5 WOODLAWN 5 GREATER GRAND CROSSING 5 GREATER GRAND CROSSING 5 SOUTH SHORE 5 WOODLAWN 5 SOUTH SHORE | Verified Verified Partially Verified Unverified Unverified Unverified Unverified Unverified Unverified Unverified | - - - - - | 9/25/1996 - 4/17/1985 - |
| 20-15-104-008-0000 20-23-413-014-0000 20-23-226-021-0000 20-23-220-018-0000 20-26-102-039-0000 20-26-102-040-0000 20-23-414-003-0000 20-23-227-003-0000 20-26-401-019-0000 20-26-401-019-0000 20-26-401-019-0000 | 5500 S UNIVERSITY AVE 1429 E 697H ST 1525 E 667H PL 1420 E MARQUETTE RD 7152 S ELLIS AVE 7154 S ELLIS AVE 1449 E 697H ST 1408 E 667H PL 1310 E 767H ST 1338 E 757H ST | Owned by City - | PD 43 RT-4 RM-5 RM-5 RS-3 RS-3 RT-4 RM-5 PD 984 B3-2 | 5 HYDE PARK 5 SOUTH SHORE 5 WOODLAWN 5 WOODLAWN 5 GREATER GRAND CROSSING 5 GREATER GRAND CROSSING 5 SOUTH SHORE 5 WOODLAWN 5 SOUTH SHORE 5 SOUTH SHORE | Verified Verified Partially Verified Unverified Unverified Unverified Unverified Unverified Unverified Unverified Unverified Unverified | - - - - - - | 9/25/1996 - 4/17/1985 - |
| 20-15-104-008-0000 20-23-413-014-0000 20-23-226-021-0000 20-23-220-018-0000 20-26-102-039-0000 20-26-102-040-0000 20-23-421-003-0000 20-23-227-003-0000 20-26-401-019-0000 20-26-402-008-0000 20-26-421-002-0000 | 5500 S UNIVERSITY AVE 1429 E 69TH ST 1525 E 66TH PL 1420 E MARQUETTE RD 7152 S ELLIS AVE 7154 S ELLIS AVE 1449 E 69TH ST 1408 E 66TH PL 1310 E 76TH ST 1333 E 75TH ST | Owned by City - | PD 43 RT-4 RM-5 RM-5 RS-3 RS-3 RT-4 RM-5 PD 984 B3-2 RS-3 | 5 HYDE PARK 5 SOUTH SHORE 5 WOODLAWN 5 WOODLAWN 5 GREATER GRAND CROSSING 5 GREATER GRAND CROSSING 5 SOUTH SHORE 5 WOODLAWN 5 SOUTH SHORE 5 SOUTH SHORE 5 SOUTH SHORE 5 SOUTH SHORE | Verified Verified Partially Verified Unverified | - - - - - - | 9/25/1996 - 4/17/1985 - |
| 20-15-104-008-0000 20-23-413-0114-0000 20-23-226-021-0000 20-23-220-018-0000 20-26-102-039-0000 20-23-414-003-0000 20-23-227-003-0000 20-26-401-019-0000 20-26-402-008-0000 20-26-402-008-0000 20-26-421-002-0000 20-26-221-0017-0000 | 5500 S UNIVERSITY AVE 1429 E 69TH ST 1525 E 66TH PL 1420 E MARQUETTE RD 7152 S ELLIS AVE 1543 E ELLIS AVE 1449 E 69TH ST 1408 E 66TH PL 1330 E 76TH ST 1353 E 75TH ST 1439 E 77TH ST 1431 E MARQUETTE RD | Owned by City - | PD 43 RT-4 RM-5 RM-5 RS-3 RS-3 RT-4 RM-5 PD 984 B3-2 RS-3 RM-5 | 5 HYDE PARK 5 SOUTH SHORE 5 WOODLAWN 5 WOODLAWN 5 GREATER GRAND CROSSING 5 SOUTH SHORE 5 WOODLAWN 5 SOUTH SHORE 5 WOODLAWN | Verified Verified Partially Verified Unverified | | 9/25/1996 - 4/17/1985 - |
| 20-15-104-008-0000 20-23-413-014-0000 20-23-226-021-0000 20-23-220-018-0000 20-26-102-039-0000 20-23-414-003-0000 20-23-227-003-0000 20-23-227-003-0000 20-26-401-019-0000 20-26-401-019-0000 20-26-401-019-0000 20-26-421-002-0000 20-23-217-016-0000 20-23-117-016-0000 | 5500 S UNIVERSITY AVE 1429 E 697H ST 1525 E 667H PL 1420 E MARQUETTE RD 7152 S ELLIS AVE 7154 S ELLIS AVE 1449 E 697H ST 1408 E 667H PL 1310 E 767H ST 1353 E 757H ST 1439 E 777H ST 1414 E MARQUETTE RD 6541 S GREENWOOD AVE | Owned by City | PD 43 RT-4 RM-5 RM-5 RS-3 RS-3 RT-4 RM-5 PD 984 B3-2 RS-3 RM-5 RT-4 | 5 HYDE PARK 5 SOUTH SHORE 5 WOODLAWN 5 WOODLAWN 5 GREATER GRAND CROSSING 5 GREATER GRAND CROSSING 5 SOUTH SHORE 5 WOODLAWN 5 SOUTH SHORE 5 SOUTH SHORE 5 WOODLAWN 5 WOODLAWN 5 WOODLAWN | Verified Verified Partially Verified Unverified | | 9/25/1996 - 4/17/1985 - |
| 20-15-104-008-0000 20-23-413-014-0000 20-23-226-021-0000 20-23-220-018-0000 20-26-102-039-0000 20-26-102-040-0000 20-23-414-003-0000 20-23-227-003-0000 20-26-401-019-0000 20-26-401-019-0000 20-26-421-002-0000 20-23-227-01 | 5500 S UNIVERSITY AVE 1429 E 697H ST 1525 E 667H PL 1420 E MARQUETTE RD 7152 S ELLIS AVE 7154 S ELLIS AVE 1449 E 697H ST 1408 E 667H PL 1310 E 767H ST 1439 E 777H ST 1414 E MARQUETTE RD 6541 S GREENWOOD AVE 1419 E 667H PL | Owned by City | PD 43 RT-4 RM-5 RM-5 RS-3 RS-3 RT-4 RM-5 PD 984 B3-2 RS-3 RM-5 RM-5 | 5 HYDE PARK 5 SOUTH SHORE 5 WOODLAWN 5 WOODLAWN 5 GREATER GRAND CROSSING 5 GREATER GRAND CROSSING 5 SOUTH SHORE 5 WOODLAWN 5 SOUTH SHORE 5 WOODLAWN 5 WOODLAWN 5 WOODLAWN | Verified Verified Partially Verified Unverified | | 9/25/1996 - 4/17/1985 - |
| 20-15-104-008-0000 20-23-413-0114-0000 20-23-226-021-0000 20-23-220-018-0000 20-26-102-039-0000 20-23-414-003-0000 20-23-227-003-0000 20-23-227-003-0000 20-26-401-019-0000 20-26-401-019-0000 20-26-421-002-0000 20-23-220-017-0000 20-23-220-017-0000 20-23-227-034-0000 20-23-227-034-0000 20-26-421-005-0000 | 5500 S UNIVERSITY AVE 1429 E 697TH ST 1525 E 667TH PL 1420 E MARQUETTE RD 7154 S ELLIS AVE 7154 S ELLIS AVE 1449 E 697TH ST 1408 E 667TH PL 1330 E 757TH ST 1439 E 77TH ST 1414 E MARQUETTE RD 6541 S GREENWOOD AVE 1419 E 667TH PL 7700 S BLACKSTONE AVE | Owned by City | PD 43 RT-4 RM-5 RM-5 RS-3 RS-3 RT-4 RM-5 PD 984 B3-2 RS-3 RM-5 RT-4 | 5 HYDE PARK 5 SOUTH SHORE 5 WOODLAWN 5 WOODLAWN 5 GREATER GRAND CROSSING 5 SOUTH SHORE 5 WOODLAWN 5 SOUTH SHORE 5 WOODLAWN 5 WOODLAWN 5 WOODLAWN 5 WOODLAWN 5 WOODLAWN 5 SOUTH SHORE | Verified Verified Partially Verified Unverified | | 9/25/1996 - 4/17/1985 - |
| 20-15-104-008-0000 20-23-413-014-0000 20-23-240-021-0000 20-23-220-018-0000 20-26-102-040-0000 20-23-414-003-0000 20-23-414-003-0000 20-23-414-003-0000 20-26-401-019-0000 20-26-401-019-0000 20-26-421-002-0000 20-23-227-034-0000 20-23-227-034-0000 20-26-421-105-0000 20-26-421-105-0000 | 5500 S UNIVERSITY AVE 1429 E 697H ST 1525 E 667H PL 1420 E MARQUETTE RD 7152 S ELLIS AVE 7154 S ELLIS AVE 1449 E 697H ST 1408 E 667H PL 1310 E 767H ST 1439 E 777H ST 1439 E 777H ST 14314 E MARQUETTE RD 6541 S GREENWOOD AVE 1419 E 667H PL 7700 S BLACKSTONE AVE 2212 E 71ST ST | Owned by City | PD 43 RT-4 RM-5 RM-5 RS-3 RS-3 RT-4 RM-5 PD 984 B3-2 RS-3 RM-5 RT-4 RM-5 RT-4 RM-5 | 5 HYDE PARK 5 SOUTH SHORE 5 WOODLAWN 5 WOODLAWN 5 GREATER GRAND CROSSING 5 GREATER GRAND CROSSING 5 SOUTH SHORE 5 WOODLAWN 5 SOUTH SHORE 5 SOUTH SHORE 5 WOODLAWN 5 WOODLAWN 5 WOODLAWN 5 WOODLAWN 5 WOODLAWN 5 SOUTH SHORE | Verified Verified Partially Verified Unverified | | 9/25/1996 - 4/17/1985 - |
| 20-15-104-008-0000 20-23-413-0114-0000 20-23-226-021-0000 20-23-220-018-0000 20-26-102-039-0000 20-23-414-003-0000 20-23-227-003-0000 20-23-227-003-0000 20-26-401-019-0000 20-26-401-019-0000 20-26-421-002-0000 20-23-220-017-0000 20-23-220-017-0000 20-23-227-034-0000 20-23-227-034-0000 20-26-421-005-0000 | 5500 S UNIVERSITY AVE 1429 E 697TH ST 1525 E 667TH PL 1420 E MARQUETTE RD 7154 S ELLIS AVE 7154 S ELLIS AVE 1449 E 697TH ST 1408 E 667TH PL 1330 E 757TH ST 1439 E 77TH ST 1414 E MARQUETTE RD 6541 S GREENWOOD AVE 1419 E 667TH PL 7700 S BLACKSTONE AVE | Owned by City - | PD 43 RT-4 RM-5 RM-5 RS-3 RS-3 RT-4 RM-5 PD 984 B3-2 RS-3 RM-5 RT-4 | 5 HYDE PARK 5 SOUTH SHORE 5 WOODLAWN 5 WOODLAWN 5 GREATER GRAND CROSSING 5 SOUTH SHORE 5 WOODLAWN 5 SOUTH SHORE 5 WOODLAWN 5 WOODLAWN 5 WOODLAWN 5 WOODLAWN 5 WOODLAWN 5 SOUTH SHORE | Verified Verified Partially Verified Unverified | | 9/25/1996 - 4/17/1985 - 6/6/1972 |
| 20-15-104-008-0000 20-23-413-014-0000 20-23-226-021-0000 20-23-220-018-0000 20-26-102-040-0000 20-26-102-040-0000 20-23-421-003-0000 20-26-401-019-0000 20-26-401-019-0000 20-26-421-002-0000 20-23-227-034-0000 20-23-227-034-0000 20-23-227-034-0000 20-23-227-034-0000 20-23-225-006-0000 | 5500 S UNIVERSITY AVE 1429 E 697H ST 1525 E 667H PL 1420 E MARQUETTE RD 7154 S ELLIS AVE 1449 E 697H ST 1408 E 667H PL 1310 E 767H ST 1439 E 777H ST 1439 E 777H ST 1414 E MARQUETTE RD 6541 S GREENWOOD AVE 1419 E 667H PL 7700 S BLACKSTONE AVE 2212 E 71ST ST 1425 E MARQUETTE RD | Owned by City - | PD 43 RT-4 RM-5 RM-5 RS-3 RS-3 RT-4 RM-5 PD 984 B3-2 RS-3 RM-5 RM-5 RS-3 RM-5 RS-3 | 5 HYDE PARK 5 SOUTH SHORE 5 WOODLAWN 5 WOODLAWN 5 GREATER GRAND CROSSING 5 GREATER GRAND CROSSING 5 SOUTH SHORE 5 WOODLAWN 5 SOUTH SHORE 5 SOUTH SHORE 5 WOODLAWN 5 WOODLAWN 5 WOODLAWN 5 WOODLAWN 5 SOUTH SHORE 5 SOUTH SHORE 5 WOODLAWN 5 WOODLAWN 5 SOUTH SHORE 5 SOUTH SHORE 5 SOUTH SHORE | Verified Verified Partially Verified Unverified | | 9/25/1996 - 4/17/1985 - |
| 20-15-104-008-0000 20-23-413-0114-0000 20-23-226-021-0000 20-23-220-018-0000 20-26-102-039-0000 20-26-102-039-0000 20-23-214-4003-0000 20-23-227-003-0000 20-26-401-019-0000 20-26-401-019-0000 20-26-421-002-0000 20-23-220-017-0000 20-23-220-017-0000 20-23-220-017-0000 20-23-220-017-0000 20-23-225-006-0000 20-23-225-006-0000 20-23-225-006-0000 20-23-225-006-0000 | 5500 S UNIVERSITY AVE 1429 E 697H ST 1525 E 667H PL 1420 E MARQUETTE RD 7152 S ELLIS AVE 7154 S ELLIS AVE 1449 E 697H ST 1408 E 667H PL 1310 E 767H ST 1353 E 757H ST 1439 E 757H ST 1431 E 767H ST 1431 E 767H ST 1431 E 767H ST 1431 E 77H ST 1431 E 77H ST 1432 E 77H ST 1434 E MARQUETTE RD 6541 S GREENWOOD AVE 1419 E 667H PL 7700 S BLACKSTONE AVE 2212 E 71ST ST 1425 E MARQUETTE RD 1916 E 73RD ST | Owned by City | PD 43 RT-4 RM-5 RM-5 RM-5 RS-3 RT-4 RM-5 PD 984 B3-2 RS-3 RM-5 RT-4 RM-5 RT-4 RM-5 RT-4 | 5 HYDE PARK 5 SOUTH SHORE 5 WOODLAWN 5 WOODLAWN 5 GREATER GRAND CROSSING 5 SOUTH SHORE 5 WOODLAWN 5 SOUTH SHORE 5 WOODLAWN 5 WOODLAWN 5 WOODLAWN 5 WOODLAWN 5 SOUTH SHORE 5 WOODLAWN 5 SOUTH SHORE 5 WOODLAWN 5 SOUTH SHORE 5 WOODLAWN 5 SOUTH SHORE | Verified Verified Partially Verified Unverified Partially Verified | | 9/25/1996 - 4/17/1985 - 6/6/1972 |
| 20-15-104-008-0000 20-23-413-0114-0000 20-23-226-021-0000 20-23-220-018-0000 20-26-102-039-0000 20-26-102-039-0000 20-23-214-4003-0000 20-23-227-003-0000 20-26-402-008-0000 20-26-402-008-0000 20-26-421-002-0000 20-23-220-017-0000 20-23-220-017-0000 20-23-220-017-0000 20-23-225-006-0000 20-23-225-006-0000 20-23-215-010-0000 20-23-412-018-0000 20-23-412-018-0000 20-23-412-018-0000 20-23-412-018-0000 20-23-412-018-0000 | 5500 S UNIVERSITY AVE 1429 E 697H ST 1525 E 667H PL 1420 E MARQUETTE RD 7152 S ELLIS AVE 7154 S ELLIS AVE 1449 E 697H ST 1408 E 697H ST 1408 E 667H PL 1310 E 767H ST 1338 E 757H ST 1439 E 77TH ST 1439 E 77TH ST 1431 E MARQUETTE RD 6541 S GREENWOOD AVE 1419 E 667H PL 7700 S BLACKSTONE AVE 2212 E 71ST ST 1425 E MARQUETTE RD 1901 E 73RD ST 6939 S DORCHESTER AVE 6933 S DORCHESTER AVE 710S S WOODLAWN AVE | Owned by City | PD 43 RT-4 RM-5 RM-5 RM-5 RS-3 RT-4 RM-5 PD 984 B3-2 RS-3 RM-5 RT-4 RM-5 RT-4 RM-5 RS-3 RT-4 RM-5 RS-3 RT-4 RT-4 RT-4 RT-4 RT-4 RT-4 RT-4 RT-4 | 5 HYDE PARK 5 SOUTH SHORE 5 WOODLAWN 5 WOODLAWN 5 GREATER GRAND CROSSING 5 SOUTH SHORE 5 WOODLAWN 5 SOUTH SHORE 5 SOUTH SHORE 5 SOUTH SHORE 5 SOUTH SHORE 5 WOODLAWN 5 WOODLAWN 5 WOODLAWN 5 WOODLAWN 5 WOODLAWN 5 SOUTH SHORE | Verified Verified Partially Verified Unverified | | 9/25/1996 - 4/17/1985 - 6/6/1972 |
| 20-15-104-008-0000 20-23-413-014-0000 20-23-426-021-0000 20-23-220-018-0000 20-26-102-040-0000 20-23-414-003-0000 20-23-414-003-0000 20-23-414-003-0000 20-26-401-019-0000 20-26-401-019-0000 20-26-401-0000 20-23-227-003-0000 20-23-227-034-0000 20-23-227-034-0000 20-23-225-006-0000 20-23-225-006-0000 20-23-412-018-0000 20-23-412-018-0000 20-23-412-018-0000 20-23-412-018-0000 20-23-412-018-0000 20-23-412-018-0000 20-23-220-033-0000 20-23-220-033-0000 | 5500 S UNIVERSITY AVE 1429 E 697H ST 1525 E 667H PL 1420 E MARQUETTE RD 7152 S ELLIS AVE 7154 S ELLIS AVE 1449 E 697H ST 1408 E 667H PL 1310 E 767H ST 1353 E 757H ST 1439 E 777H ST 1431 E 777H ST 1414 E MARQUETTE RD 6541 S GREENWOOD AVE 1419 E 667H PL 7700 S BLACKSTONE AVE 2212 E 71ST ST 1425 E MARQUETTE RD 6933 S DORCHESTER AVE 6933 S DORCHESTER AVE 6933 S DORCHESTER AVE 1055 S WOODLAWN AVE 1450 E MARQUETTE RD | Owned by City | PD 43 RT-4 RM-5 RM-5 RS-3 RS-3 RT-4 RM-5 PD 984 B3-2 RS-3 RM-5 RT-4 RM-5 RS-3 RM-5 RT-4 RM-7 RM-7 RM-7 RM-7 RM-7 RM-7 RM-7 RM-7 | 5 HYDE PARK 5 SOUTH SHORE 5 WOODLAWN 5 WOODLAWN 5 GREATER GRAND CROSSING 5 GREATER GRAND CROSSING 5 SOUTH SHORE 5 WOODLAWN 5 SOUTH SHORE 5 SOUTH SHORE 5 WOODLAWN 5 WOODLAWN 5 WOODLAWN 5 WOODLAWN 5 SOUTH SHORE 5 GREATER GRAND CROSSING 5 WOODLAWN | Verified Verified Partially Verified Unverified | | 9/25/1996 - 4/17/1985 - 6/6/1972 |
| 20-15-104-008-0000 20-23-413-0114-0000 20-23-126-021-0000 20-23-226-021-0000 20-26-102-039-0000 20-26-102-039-0000 20-23-414-003-0000 20-23-414-003-0000 20-23-227-003-0000 20-26-402-1002-0000 20-26-402-1002-0000 20-23-217-002-0000 20-23-117-016-0000 20-23-117-016-0000 20-23-227-034-0000 20-23-217-0000 20-23-117-016-0000 20-23-117-016-0000 20-23-117-016-0000 20-23-117-016-0000 20-23-117-016-0000 20-23-117-016-0000 20-23-117-016-0000 20-23-117-016-0000 20-23-117-016-0000 20-23-117-016-0000 20-23-117-016-0000 20-23-117-016-0000 20-23-117-016-0000 20-23-117-016-0000 20-23-117-016-0000 20-23-117-016-0000 20-23-117-016-0000 20-23-117-016-0000 20-23-117-016-0000 | 5500 S UNIVERSITY AVE 1429 E 69TH ST 1525 E 66TH PL 1420 E MARQUETTE RD 7152 S ELUS AVE 7154 S ELUS AVE 1449 E 69TH ST 1408 E 66TH PL 1310 E 76TH ST 1353 E 75TH ST 1414 E MARQUETTE RD 6541 S GREENWOOD AVE 1419 E 66TH PL 7700 S BLACKSTONE AVE 2212 E 71ST ST 1415 E 71ST ST 1416 E 73RD ST 6939 S DORCHESTER AVE 7105 S WOODLAWH AVE 1450 E MARQUETTE RD | Owned by City | PD 43 RT-4 RM-5 RM-5 RM-5 RS-3 RT-4 RM-5 PD 984 B3-2 RS-3 RM-5 RT-4 RM-5 RS-3 B1-3 RM-5 RT-4 RT-4 RT-4 RT-4 RS-3 RM-5 RT-4 | 5 HYDE PARK 5 SOUTH SHORE 5 WOODLAWN 5 WOODLAWN 5 GREATER GRAND CROSSING 5 SOUTH SHORE 5 WOODLAWN 5 SOUTH SHORE 5 SOUTH SHORE 5 SOUTH SHORE 5 WOODLAWN 5 WOODLAWN 5 WOODLAWN 5 SOUTH SHORE 5 SOUTH SHO | Verified Verified Verified Dartially Verified Unverified Verified Partially Verified Verified Partially Verified Partially Verified | | 9/25/1996 - 4/17/1985 - 6/6/1972 |
| 20-15-104-008-0000 20-23-413-0114-0000 20-23-426-021-0000 20-23-220-018-0000 20-26-102-039-0000 20-26-102-039-0000 20-23-414-003-0000 20-23-227-003-0000 20-26-402-008-0000 20-26-402-008-0000 20-26-402-008-0000 20-23-220-017-0000 20-23-220-017-0000 20-23-220-017-0000 20-23-221-010-0000 20-23-221-010-0000 20-23-221-010-0000 20-23-412-018-0000 20-23-412-018-0000 20-23-23-116-013-0000 20-23-116-013-0000 20-23-116-013-0000 20-23-116-013-0000 20-23-112-006-0000 | 5500 S UNIVERSITY AVE 1429 E 697TH ST 1525 E 667TH PL 1420 E MARQUETTE RD 7152 S ELLIS AVE 7154 S ELLIS AVE 1449 E 697TH ST 1408 E 667TH PL 1310 E 767TH ST 1338 E 757TH ST 1439 E 77TH ST 1439 E 77TH ST 1439 E 77TH ST 1439 E 667TH PL 7700 S BLACKSTONE AVE 2212 E 71ST ST 1425 E MARQUETTE RD 1916 E 73RD ST 1939 S DORCHESTER AVE 1933 S DORCHESTER AVE 7105 S WOODLAWN AVE 1450 E MARQUETTE RD 1504 S GREENWOOD AVE | Owned by City | PD 43 RT-4 RM-5 RM-5 RM-5 RS-3 RT-4 RM-5 PD 984 B3-2 RS-3 RM-5 RT-4 RM-5 RT-4 RM-5 RS-3 B1-3 RM-5 RT-4 RT-4 RT-4 RT-4 RT-4 RT-4 RT-4 RT-4 | 5 HYDE PARK 5 SOUTH SHORE 5 WOODLAWN 5 WOODLAWN 5 GREATER GRAND CROSSING 5 SOUTH SHORE 5 WOODLAWN 5 SOUTH SHORE 5 SOUTH SHORE 5 SOUTH SHORE 5 SOUTH SHORE 5 WOODLAWN 5 WOODLAWN 5 WOODLAWN 5 WOODLAWN 5 WOODLAWN 5 SOUTH SHORE 5 WOODLAWN 5 WOODLAWN 5 WOODLAWN | Verified Verified Partially Verified Unverified Partially Verified Unverified Unverified Partially Verified Partially Verified Partially Verified Partially Verified | | 9/25/1996 - 4/17/1985 - 6/6/1972 |
| 20-15-104-008-0000 20-23-413-014-0000 20-23-240-021-0000 20-23-220-018-0000 20-26-102-039-0000 20-26-102-040-0000 20-23-414-003-0000 20-23-414-003-0000 20-26-401-019-0000 20-26-401-019-0000 20-26-401-0000 20-23-117-016-0000 20-23-127-034-0000 20-23-227-034-0000 20-23-225-006-0000 20-23-225-006-0000 20-23-412-018-0000 20-23-412-018-0000 20-23-412-018-0000 20-23-411-018-0000 20-23-411-018-0000 20-23-211-018-0000 20-23-211-018-0000 20-23-211-018-0000 20-23-211-018-0000 20-23-211-018-0000 20-23-211-018-0000 20-23-116-013-0000 20-23-112-006-0000 20-23-112-006-0000 20-23-122-006-0000 20-23-122-006-0000 | 5500 S UNIVERSITY AVE 1429 E 697TH ST 1525 E 667TH PL 1420 E MARQUETTE RD 7152 S ELLIS AVE 7154 S ELLIS AVE 1449 E 697TH ST 1408 E 667TH PL 1310 E 767TH ST 1439 E 777TH ST 1439 E 777TH ST 1439 E 777TH ST 1431 E MARQUETTE RD 6541 S GREENWOOD AVE 1419 E 667TH PL 7700 S BLACKSTONE AVE 2212 E 71ST ST 1425 E MARQUETTE RD 1936 E 73RD ST 6939 S DORCHESTER AVE 6933 S DORCHESTER AVE 1933 S DORCHESTER AVE 1450 E MARQUETTE RD 1550 S WOODLAWN AVE 1450 E MARQUETTE RD 15648 S DREXEL AVE | Owned by City | PD 43 RT-4 RM-5 RM-5 RS-3 RS-3 RT-4 RM-5 PD 984 B3-2 RS-3 RM-5 RT-4 RM-5 RS-3 RM-5 RT-4 RM-5 RS-3 RM-5 RT-4 RM-5 RT-4 RT-4 RT-4 RT-4 RT-4 RT-4 RT-4 RT-4 | 5 HYDE PARK 5 SOUTH SHORE 5 WOODLAWN 5 WOODLAWN 5 GREATER GRAND CROSSING 5 GREATER GRAND CROSSING 5 SOUTH SHORE 5 WOODLAWN 5 SOUTH SHORE 5 SOUTH SHORE 5 WOODLAWN 5 WOODLAWN 5 WOODLAWN 5 SOUTH SHORE 5 SOUTH SHORE 5 SOUTH SHORE 5 WOODLAWN 5 SOUTH SHORE 5 WOODLAWN 5 WOODLAWN 5 WOODLAWN 5 WOODLAWN 5 WOODLAWN 5 WOODLAWN | Verified Verified Partially Verified Unverified Partially Verified Partially Verified Partially Verified Verified Unverified Unverified Unverified Unverified Unverified Unverified Unverified Unverified Verified Partially Verified | | 9/25/1996 - 4/17/1985 - 6/6/1972 |
| 20-15-104-008-0000 20-23-413-0114-0000 20-23-1226-021-0000 20-23-226-021-0000 20-26-102-039-0000 20-26-102-039-0000 20-23-414-003-0000 20-23-414-003-0000 20-23-227-003-0000 20-26-401-019-0000 20-26-401-019-0000 20-23-21-002-0000 20-23-117-016-0000 20-23-117-016-0000 20-23-217-034-0000 20-23-217-034-0000 20-23-217-034-0000 20-23-117-016-0000 20-23-117-016-0000 20-23-117-016-0000 20-23-117-016-0000 20-23-117-016-0000 20-23-117-016-0000 20-23-117-016-0000 20-23-117-016-0000 20-23-117-016-0000 20-23-117-016-0000 20-23-117-016-0000 20-23-116-013-0000 20-23-116-013-0000 20-23-122-006-0000 20-23-122-006-0000 20-23-220-0214-0000 20-23-220-014-0000 20-23-220-014-0000 | 5500 S UNIVERSITY AVE 1429 E 69TH ST 1525 E 66TH PL 1420 E MARQUETTE RD 7152 S ELUS AVE 1449 E 69TH ST 1449 E 69TH ST 1449 E 69TH ST 1430 E 75TH ST 1353 E 75TH ST 1431 E MARQUETTE RD 6541 S GREENWOOD AVE 1449 E 69TH PL 7700 S BLACKSTONE AVE 2212 E 71ST ST 1412 E MARQUETTE RD 1916 E 73RD ST 6939 S DORCHESTER AVE 7105 S WOODLAWN AVE 1450 E MARQUETTE RD 6648 S ORCHESTER RVE 7105 S WOODLAWN AVE 1450 E MARQUETTE RD 1440 E MARQUETTE RD 1440 E MARQUETTE RD 1440 E MARQUETTE RD 1440 E MARQUETTE RD | Owned by City | PD 43 RT-4 RM-5 RM-5 RS-3 RT-4 RM-5 PD 984 B3-2 RS-3 RT-4 RM-5 RT-4 RM-5 RS-3 B1-3 RM-5 RT-4 RT-4 RT-4 RT-4 RS-3 RM-5 RT-4 RT-4 RS-3 RM-5 RT-4 RT-4 RT-4 RS-3 RM-5 RT-4 RT-4 RT-4 RT-4 RT-4 RM-5 RT-4 RT-5 RT-4 RT-5 RT-4 RT-5 RT-5 RT-6 | 5 HYDE PARK 5 SOUTH SHORE 5 WOODLAWN 5 WOODLAWN 5 GREATER GRAND CROSSING 5 SOUTH SHORE 5 WOODLAWN 5 SOUTH SHORE 5 SOUTH SHORE 5 SOUTH SHORE 5 WOODLAWN 5 WOODLAWN 5 WOODLAWN 5 SOUTH SHORE 5 WOODLAWN | Verified Verified Verified Partially Verified Unverified Verified Unverified Verified Verified Verified Verified Verified Verified Unverified Verified Verified | | 9/25/1996 - 4/17/1985 - 6/6/1972 |
| 20-15-104-008-0000 20-23-413-014-0000 20-23-413-014-0000 20-23-220-018-0000 20-26-102-039-0000 20-26-102-039-0000 20-23-227-003-0000 20-23-217-003-0000 20-23-217-003-0000 20-26-402-008-0000 20-26-402-008-0000 20-26-402-008-0000 20-23-217-016-0000 20-23-220-017-0000 20-23-227-034-0000 20-23-225-006-0000 20-23-213-010-0000 20-23-412-018-0000 20-23-412-018-0000 20-23-412-018-0000 20-23-116-013-0000 20-23-122-006-0000 20-23-220-014-0000 20-23-220-014-0000 20-23-220-014-0000 20-23-220-014-0000 20-23-220-014-0000 20-23-220-014-0000 20-23-220-014-0000 20-23-220-014-0000 20-23-220-014-0000 20-23-220-014-0000 20-23-220-014-0000 20-23-220-014-0000 | 5500 S UNIVERSITY AVE 1429 E 697TH ST 1525 E 667TH PL 1420 E MARQUETTE RD 7152 S ELLIS AVE 7154 S ELLIS AVE 1449 E 697TH ST 1430 E 697TH ST 1430 E 757TH ST 1430 E 77TH ST 1439 E 667TH PL 7700 S BLACKSTONE AVE 2212 E 71ST ST 1425 E MARQUETTE RD 1916 E 73RD ST 1939 S DORCHESTER AVE 1933 S DORCHESTER AVE 1450 E MARQUETTE RD 1440 E MARQUETTE RD 1440 E MARQUETTE RD 1442 E MARQUETTE RD 1442 E MARQUETTE RD 1442 E MARQUETTE RD | Owned by City | PD 43 RT-4 RM-5 RM-5 RM-5 RS-3 RT-4 RM-5 PD 984 B3-2 RS-3 RM-5 RT-4 RM-5 RT-4 RM-5 RT-4 RT-4 RT-4 RT-4 RT-4 RT-4 RT-4 RT-4 | 5 HYDE PARK 5 SOUTH SHORE 5 WOODLAWN 5 WOODLAWN 5 GREATER GRAND CROSSING 5 GREATER GRAND CROSSING 5 SOUTH SHORE 5 WOODLAWN 5 SOUTH SHORE 5 SOUTH SHORE 5 WOODLAWN 5 WOODLAWN 5 WOODLAWN 5 WOODLAWN 5 WOODLAWN 5 SOUTH SHORE 5 WOODLAWN | Verified Verified Verified Partially Verified Unverified Partially Verified Unverified | | 9/25/1996 - 4/17/1985 - 6/6/1972 |
| 20-15-104-008-0000 20-23-413-014-0000 20-23-426-021-0000 20-23-220-018-0000 20-26-102-039-0000 20-26-102-040-0000 20-23-414-003-0000 20-23-414-003-0000 20-26-401-019-0000 20-26-401-019-0000 20-26-401-0000 20-23-227-003-0000 20-23-227-034-0000 20-23-227-034-0000 20-23-225-006-0000 20-23-225-006-0000 20-23-412-018-0000 20-23-412-018-0000 20-23-412-018-0000 20-23-316-013-0000 20-23-316-013-0000 20-23-312-010-0000 20-23-312-010-0000 20-23-322-00000 20-23-322-00000 20-23-322-00000 20-23-322-00000 20-23-322-00000 20-23-322-0014-0000 20-23-322-014-0000 20-23-322-014-0000 20-23-320-024-0000 20-23-301-010-0000 | 5500 S UNIVERSITY AVE 1429 E 697TH ST 1525 E 667TH PL 1420 E MARQUETTE RD 7152 S ELLIS AVE 7154 S ELLIS AVE 1449 E 697TH ST 1408 E 667TH PL 1310 E 767TH ST 1439 E 77TH ST 1439 E 77TH ST 1431 E 767TH ST 1431 E 767TH ST 1431 E MARQUETTE RD 6541 S GREENWOOD AVE 1419 E 667TH PL 7700 S BLACKSTONE AVE 2212 E 71ST ST 1425 E MARQUETTE RD 1916 E 73RD ST 6939 S DORCHESTER AVE 6933 S DORCHESTER AVE 1933 S DORCHESTER AVE 1450 E MARQUETTE RD 16504 S GREENWOOD AVE 648 S DREVEL AVE 1440 E MARQUETTE RD 1442 E MARQUETTE RD 1443 E 667TH PL 1443 E 667TH PL 1450 S DORCHESTER AVE | Owned by City | PD 43 RT-4 RM-5 RM-5 RS-3 RS-3 RT-4 RM-5 PD 984 B3-2 RS-3 RM-5 RT-4 RM-5 RS-3 RM-5 RT-4 RM-5 RS-3 RM-5 RT-4 RT-4 RT-4 RT-4 RT-4 RT-4 RT-4 RT-4 | 5 HYDE PARK 5 SOUTH SHORE 5 WOODLAWN 5 WOODLAWN 5 GREATER GRAND CROSSING 5 GREATER GRAND CROSSING 5 SOUTH SHORE 5 WOODLAWN 5 SOUTH SHORE 5 SOUTH SHORE 5 WOODLAWN 5 WOODLAWN 5 WOODLAWN 5 WOODLAWN 5 SOUTH SHORE 6 SOUTH SHORE 5 SOUTH SHORE 6 SOUTH SHORE 5 SOUTH SHORE 6 SOUTH SHORE 5 WOODLAWN 5 SOUTH SHORE | Verified Verified Partially Verified Unverified Verified Partially Verified Verified Unverified Unverified Unverified Unverified Unverified Unverified | | 9/25/1996 - 4/17/1985 - 6/6/1972 |
| 20-15-104-008-0000 20-23-413-0114-0000 20-23-1226-021-0000 20-23-220-0118-0000 20-26-102-039-0000 20-26-102-039-0000 20-23-214-4003-0000 20-23-217-003-0000 20-23-217-003-0000 20-26-401-019-0000 20-26-401-019-0000 20-23-210-017-0000 20-23-217-016-0000 20-23-217-016-0000 20-23-217-016-0000 20-23-217-016-0000 20-23-217-016-0000 20-23-217-016-0000 20-23-217-016-0000 20-23-117-016-0000 20-23-117-016-0000 20-23-117-016-0000 20-23-117-016-0000 20-23-117-016-0000 20-23-117-016-0000 20-23-117-016-0000 20-23-117-016-0000 20-23-122-006-0000 20-23-122-006-0000 20-23-220-014-0000 20-23-220-014-0000 20-23-220-014-0000 20-23-220-014-0000 20-23-220-014-0000 20-23-210-010-0000 20-23-2410-1010-0000 20-23-411-010-0000 20-23-411-010-0000 20-23-411-010-0000 20-23-241-010-0000 | 5500 S UNIVERSITY AVE 1429 E 69TH ST 1525 E 66TH PL 1420 E MARQUETTE RD 7152 S ELLIS AVE 1449 E 69TH ST 1408 E 66TH PL 1410 E 69TH ST 1408 E 66TH PL 1310 E 76TH ST 1353 E 75TH ST 1414 E MARQUETTE RD 6541 S GREENWOOD AVE 149 E 66TH PL 7700 S BLACKSTONE AVE 2212 E 71ST ST 1412 E MARQUETTE RD 1916 E 73RD ST 6939 S DORCHESTER AVE 6933 S DORCHESTER AVE 7105 S WOODLAWN AVE 1450 E MARQUETTE RD 1440 E MARQUETTE RD 1440 E MARQUETTE RD 1440 E MARQUETTE RD 1441 E MARQUETTE RD 1442 E MARQUETTE RD 1442 E MARQUETTE RD 1440 E MARQUETTE RD 1463 E 66TH PL 14736 S DORCHESTER AVE 14636 S DREXEL AVE 14636 S DREXEL AVE | Owned by City | PD 43 RT-4 RM-5 RM-5 RS-3 RT-4 RM-5 PD 984 B3-2 RS-3 RM-5 RT-4 RM-5 RS-3 B1-3 RM-5 RT-4 RT-4 RT-4 RT-4 RS-3 RM-5 RT-4 RT-4 RT-4 RT-4 RS-3 RM-5 RT-4 RT-4 RT-4 RS-3 RM-5 RT-4 RT-4 RT-4 RT-4 RS-3 RM-5 RT-4 RT-4 RT-4 RT-5 RM-5 RM-5 RM-5 | 5 HYDE PARK 5 SOUTH SHORE 5 WOODLAWN 5 WOODLAWN 5 GREATER GRAND CROSSING 5 SOUTH SHORE 5 WOODLAWN 5 SOUTH SHORE 5 SOUTH SHORE 5 SOUTH SHORE 5 SOUTH SHORE 5 WOODLAWN 5 WOODLAWN 5 WOODLAWN 5 SOUTH SHORE 5 WOODLAWN 5 SOUTH SHORE | Verified Verified Verified Partially Verified Unverified Verified Unverified | | 9/25/1996 - 4/17/1985 - 6/6/1972 |
| 20-15-104-008-0000 20-23-413-014-0000 20-23-426-021-0000 20-23-220-018-0000 20-26-102-039-0000 20-26-102-040-0000 20-23-414-003-0000 20-23-414-003-0000 20-26-401-019-0000 20-26-401-019-0000 20-26-401-0000 20-23-227-003-0000 20-23-227-034-0000 20-23-227-034-0000 20-23-225-006-0000 20-23-225-006-0000 20-23-412-018-0000 20-23-412-018-0000 20-23-412-018-0000 20-23-316-013-0000 20-23-316-013-0000 20-23-312-010-0000 20-23-312-010-0000 20-23-322-00000 20-23-322-00000 20-23-322-00000 20-23-322-00000 20-23-322-00000 20-23-322-0014-0000 20-23-322-014-0000 20-23-322-014-0000 20-23-320-024-0000 20-23-301-010-0000 | 5500 S UNIVERSITY AVE 1429 E 697TH ST 1525 E 667TH PL 1420 E MARQUETTE RD 7152 S ELLIS AVE 7154 S ELLIS AVE 1449 E 697TH ST 1408 E 667TH PL 1310 E 767TH ST 1353 E 757TH ST 1439 E 77TH ST 1439 E 77TH ST 1439 E 77TH ST 1439 E 77TH ST 1439 E 667TH PL 7700 S BLACKSTONE AVE 2212 E 71ST ST 1425 E MARQUETTE RD 1916 E 73RD ST 1939 S DORCHESTER AVE 1933 S DORCHESTER AVE 1450 E MARQUETTE RD 1450 S WOODLAWN AVE 1450 E MARQUETTE RD 1404 E MARQUETTE RD 1405 S ODCCHESTER AVE 1406 E MARQUETTE RD 1406 E MARQUETTE RD 1406 E S ODCCHESTER AVE 1406 E MARQUETTE RD 1407 E MARQUETTE RD 1408 E 667TH PL 1576 S DORCHESTER AVE 1575 S DORCHESTER S S S DORCHESTER S S S DORCHESTER S S S DORCHESTER S S S D S S D S S S S S S S D S S D S S D S S D S S S S S S S S S S S S S S S S S S S S | Owned by City | PD 43 RT-4 RM-5 RM-5 RS-3 RT-4 RM-5 PD 984 B3-2 RS-3 RM-5 RT-4 RM-5 RT-4 RM-5 RT-4 RT-4 RT-4 RT-4 RT-4 RT-4 RT-4 RT-5 RT-4 RT-4 RT-5 RT-4 RT-4 RT-4 RT-4 RT-5 RT-4 RT-4 RT-4 RT-4 RT-5 RT-4 RT-5 RT-4 RT-4 RT-4 RT-5 RT-4 RT-5 RT-4 RT-5 RT-5 RT-4 RT-5 RT-1 | 5 HYDE PARK 5 SOUTH SHORE 5 WOODLAWN 5 WOODLAWN 5 GREATER GRAND CROSSING 5 GREATER GRAND CROSSING 5 SOUTH SHORE 5 WOODLAWN 5 WOODLAWN 5 WOODLAWN 5 WOODLAWN 5 WOODLAWN 5 WOODLAWN 5 SOUTH SHORE 5 WOODLAWN 5 SOUTH SHORE 5 SOUTH SHORE 5 SOUTH SHORE | Verified Verified Verified Partially Verified Unverified | | 9/25/1996 - 4/17/1985 - 6/6/1972 |
| 20-15-104-008-0000 20-23-413-014-0000 20-23-420-01-0000 20-23-220-018-0000 20-26-102-039-0000 20-26-102-039-0000 20-23-214-003-0000 20-23-217-003-0000 20-23-217-003-0000 20-26-402-008-0000 20-26-402-008-0000 20-26-402-008-0000 20-23-217-016-0000 20-23-227-034-0000 20-23-227-034-0000 20-23-225-006-0000 20-23-215-010-0000 20-23-412-018-0000 20-23-412-018-0000 20-23-116-013-0000 20-23-120-010-0000 20-23-120-010-0000 20-23-120-010-0000 20-23-120-010-0000 20-23-120-010-0000 20-23-120-010-0000 20-23-120-010-0000 20-23-120-010-0000 20-23-220-014-0000 20-23-220-024-0000 20-23-220-014-0000 20-23-220-024-0000 20-23-220-024-0000 20-23-220-024-0000 20-23-220-024-0000 20-23-220-024-0000 20-23-220-024-0000 20-23-220-024-0000 20-23-221-0000 20-23-220-024-0000 20-23-221-010-0000 20-23-221-0000 20-23-240-10000 20-24-244-25-0000 20-24-428-004-0000 | 5500 S UNIVERSITY AVE 1429 E 69TH ST 1525 E 66TH PL 1420 E MARQUETTE RD 7152 S ELLIS AVE 1449 E 69TH ST 1408 E 66TH PL 1410 E 69TH ST 1408 E 66TH PL 1310 E 76TH ST 1353 E 75TH ST 1414 E MARQUETTE RD 6541 S GREENWOOD AVE 149 E 66TH PL 7700 S BLACKSTONE AVE 2212 E 71ST ST 1412 E MARQUETTE RD 1916 E 73RD ST 6939 S DORCHESTER AVE 6933 S DORCHESTER AVE 7105 S WOODLAWN AVE 1450 E MARQUETTE RD 1440 E MARQUETTE RD 1440 E MARQUETTE RD 1440 E MARQUETTE RD 1441 E MARQUETTE RD 1442 E MARQUETTE RD 1442 E MARQUETTE RD 1440 E MARQUETTE RD 1463 E 66TH PL 14736 S DORCHESTER AVE 14636 S DREXEL AVE 14636 S DREXEL AVE | Owned by City | PD 43 RT-4 RM-5 RM-5 RS-3 RT-4 RM-5 PD 984 B3-2 RS-3 RM-5 RT-4 RM-5 RS-3 B1-3 RM-5 RT-4 RT-4 RT-4 RT-4 RS-3 RM-5 RT-4 RT-4 RT-4 RT-4 RS-3 RM-5 RT-4 RT-4 RT-4 RS-3 RM-5 RT-4 RT-4 RT-4 RT-4 RS-3 RM-5 RT-4 RT-4 RT-4 RT-5 RM-5 RM-5 RM-5 | 5 HYDE PARK 5 SOUTH SHORE 5 WOODLAWN 5 WOODLAWN 5 GREATER GRAND CROSSING 5 SOUTH SHORE 5 WOODLAWN 5 SOUTH SHORE 5 SOUTH SHORE 5 SOUTH SHORE 5 WOODLAWN 5 WOODLAWN 5 WOODLAWN 5 SOUTH SHORE 5 WOODLAWN 5 SOUTH SHORE | Verified Verified Verified Partially Verified Unverified Verified Unverified | | 9/25/1996 - 4/17/1985 - 6/6/1972 |
| 20-15-104-008-0000 20-23-413-014-0000 20-23-413-014-0000 20-23-220-018-0000 20-26-102-039-0000 20-26-102-040-0000 20-23-414-003-0000 20-23-414-003-0000 20-26-401-019-0000 20-26-401-019-0000 20-26-401-009-0000 20-23-117-016-0000 20-23-227-034-0000 20-23-227-034-0000 20-23-227-034-0000 20-23-225-006-0000 20-23-412-050-0000 20-23-412-050-0000 20-23-412-050-0000 20-23-412-050-0000 20-23-412-050-0000 20-23-412-050-0000 20-23-412-050-0000 20-23-412-050-0000 20-23-412-050-0000 20-23-20-050-0000 20-23-20-050-0000 20-23-20-050-0000 20-23-20-050-0000 20-23-20-050-0000 20-23-20-050-0000 20-23-20-050-0000 20-23-20-050-0000 20-23-20-050-0000 20-23-20-050-0000 20-23-20-050-0000 20-23-20-050-0000 20-23-20-050-0000 20-23-20-050-0000 20-23-401-010-0000 20-23-401-010-0000 20-23-401-010-0000 20-23-401-010-0000 20-23-401-010-0000 20-23-401-010-0000 | 5500 S UNIVERSITY AVE 1429 E 69TH ST 1525 E 66TH PL 1420 E MARQUETTE RD 7152 S ELLIS AVE 7154 S ELLIS AVE 1449 E 69TH ST 1408 E 66TH PL 1310 E 76TH ST 1353 E 75TH ST 1414 E MARQUETTE RD 6541 S GREENWOOD AVE 1419 E 66TH PL 7700 S BLACKSTONE AVE 2212 E 71ST ST 1916 E 73RD ST 6939 S DORCHESTER AVE 6933 S DORCHESTER AVE 7105 S WOODLAWN AVE 1450 E MARQUETTE RD 6540 S GREENWOOD AVE 6648 S DREXEL AVE 1404 E MARQUETTE RD 1412 E MARQUETTE RD 1402 E MARQUETTE RD 1404 E MARQUETTE RD 1405 E MARQUETTE RD 1406 E ARQUETTE RD 1407 E MARQUETTE RD 1407 E MARQUETTE RD 1408 E MARQUETTE RD 1409 E MARQUETTE RD 1409 E MARQUETTE RD 1401 E MARQUETTE RD 1401 E MARQUETTE RD 1402 E MARQUETTE RD 1403 E 66TH PL 6736 S DORCHESTER AVE 1708 E 71ST ST 1200 E 71ST ST 16738 S DORCHESTER AVE | Owned by City | PD 43 RT-4 RM-5 RM-5 RS-3 RS-3 RT-4 RM-5 PD 984 B3-2 RS-3 RM-5 RT-4 RM-5 RS-3 RM-5 RT-4 RM-5 RS-3 RM-5 RT-4 RM-5 RT-4 RT-4 RT-4 RT-4 RT-4 RT-4 RT-4 RT-4 | 5 HYDE PARK 5 SOUTH SHORE 5 WOODLAWN 5 WOODLAWN 5 GREATER GRAND CROSSING 5 GREATER GRAND CROSSING 5 SOUTH SHORE 5 WOODLAWN 5 SOUTH SHORE 5 SOUTH SHORE 5 WOODLAWN 5 WOODLAWN 5 WOODLAWN 5 SOUTH SHORE 5 WOODLAWN 5 SOUTH SHORE 5 SOUTH SHORE 5 SOUTH SHORE 5 SOUTH SHORE | Verified Verified Verified Partially Verified Unverified | | 9/25/1996 - 4/17/1985 - 6/6/1972 |
| 20-15-104-008-0000 20-23-413-0114-0000 20-23-1226-021-0000 20-23-220-0118-0000 20-26-102-039-0000 20-26-102-039-0000 20-23-414-003-0000 20-23-414-003-0000 20-23-414-003-0000 20-26-401-019-0000 20-26-401-019-0000 20-23-117-016-0000 20-23-117-016-0000 20-23-117-016-0000 20-23-127-034-0000 20-23-127-034-0000 20-23-121-0000 20-23-121-0000 20-23-121-0000 20-23-121-0000 20-23-121-00000 20-23-122-006-0000 20-23-122-006-0000 20-23-122-006-0000 20-23-122-006-0000 20-23-122-006-0000 20-23-122-006-0000 20-23-122-006-0000 20-23-122-006-0000 20-23-122-006-0000 20-23-122-006-0000 20-23-122-006-0000 20-23-122-006-0000 20-23-122-006-0000 20-23-121-0000 20-23-121-00000 20-23-121-00000 20-23-121-00000 20-23-121-00000 20-23-121-00000 20-23-121-00000 20-23-20-011-00000 20-23-20-011-00000 20-23-20-011-00000 20-23-20-011-00000 20-23-20-011-00000 20-23-20-011-00000 20-23-20-011-00000 20-23-20-011-00000 20-23-20-011-00000 20-23-20-011-00000 20-23-20-011-00000 20-23-20-011-00000 20-23-20-011-00000 20-23-20-011-00000 20-23-20-011-00000 20-23-20-011-00000 20-23-20-011-00000 20-23-20-011-00000 20-23-20-011-00000 20-23-20-011-00000 20-23-20-011-00000 20-23-20-011-00000 20-23-20-011-00000 20-23-20-011-00000 20-23-20-011-00000 | 5500 S UNIVERSITY AVE 1429 E 69TH ST 1525 E 66TH PL 1420 E MARQUETTE RD 7152 S ELLIS AVE 1449 E 69TH ST 1408 E 66TH PL 1430 E 75TH ST 1430 E 75TH ST 1431 E 75TH ST 1431 E 77TH ST 1432 E 77TH ST 1433 E 77TH ST 1434 E 77TH ST 1434 E 77TH ST 1435 E 77TH ST 1436 E 77TH ST 1436 E 77TH ST 1436 E 77TH ST 1437 E | Owned by City | PD 43 RT-4 RM-5 RM-5 RM-5 RS-3 RT-4 RM-5 PD 984 B3-2 RS-3 RM-5 RT-4 RM-5 RS-3 B1-3 RM-5 RT-4 RT-4 RT-4 RS-3 RM-5 RT-4 RT-4 RT-4 RS-3 RM-5 RT-4 RT-4 RT-4 RT-4 RT-4 RT-4 RT-5 RM-5 RM-5 RM-5 RM-5 RT-4 RT-4 RT-4 RT-4 RT-4 RT-4 RT-4 RT-4 | 5 HYDE PARK 5 SOUTH SHORE 5 WOODLAWN 5 WOODLAWN 5 GREATER GRAND CROSSING 5 SOUTH SHORE 5 WOODLAWN 5 SOUTH SHORE 5 SOUTH SHORE 5 SOUTH SHORE 5 WOODLAWN 5 WOODLAWN 5 WOODLAWN 5 SOUTH SHORE | Verified Verified Verified Partially Verified Unverified Verified Partially Verified Verified Verified Unverified | | 9/25/1996 - 4/17/1985 - 6/6/1972 |
| 20-15-104-008-0000 20-23-413-014-0000 20-23-420-01-0000 20-23-220-018-0000 20-26-102-039-0000 20-26-102-039-0000 20-23-214-003-0000 20-23-217-003-0000 20-23-217-003-0000 20-26-402-008-0000 20-26-402-008-0000 20-26-402-008-0000 20-23-217-016-0000 20-23-227-034-0000 20-23-227-034-0000 20-23-225-006-0000 20-23-215-010-0000 20-23-412-018-0000 20-23-412-018-0000 20-23-116-013-0000 20-23-120-0000 20-23-120-0000 20-23-120-0000 20-23-120-0000 20-23-116-010000 20-23-120-0000 20-23-120-0000 20-23-120-0000 20-23-120-0000 20-23-220-014-0000 20-23-220-014-0000 20-23-220-014-0000 20-23-220-014-0000 20-23-220-024-0000 20-23-220-024-0000 20-23-23-401-010-0000 20-23-23-401-010-0000 20-23-401-010-0000 20-23-401-010-0000 20-23-200-03-0000 20-23-401-010-0000 20-23-401-011-00000 20-25-208-039-0000 20-25-208-039-0000 20-25-208-039-0000 20-25-208-039-0000 20-25-208-039-0000 | 5500 S UNIVERSITY AVE 1429 E 697TH ST 1525 E 667TH PL 1420 E MARQUETTE RD 7152 S ELLIS AVE 7154 S ELLIS AVE 1449 E 697TH ST 1408 E 667TH PL 1310 E 767TH ST 1353 E 757TH ST 1439 E 777TH ST 1439 E 777TH ST 1431 E 77TH ST 1431 E 77TH ST 1431 E 77TH ST 1431 E 667TH PL 1431 E 667TH PL 1431 E 667TH PL 1431 E 74TH ST 1432 E 74TH ST 1425 E MARQUETTE RD 1916 E 73RD ST 1939 S DORCHESTER AVE 1933 S DORCHESTER AVE 1405 E MARQUETTE RD 1450 E MARQUETTE RD 1450 E MARQUETTE RD 1450 E MARQUETTE RD 1441 E MARQUETTE RD 1442 E MARQUETTE RD 1443 E 667TH PL 15736 S DORCHESTER AVE 1708 E 71ST ST 12000 E 71ST ST 15738 S DORCHESTER AVE 1744 S MERRILL AVE 17338 S GREENWOOD AVE | Owned by City | PD 43 RT-4 RM-5 RM-5 RS-3 RT-4 RM-5 PD 984 B3-2 RS-3 RT-4 RM-5 RT-4 RM-5 RT-4 RM-5 RT-4 RT-4 RT-4 RT-4 RT-4 RT-4 RT-4 RT-4 | 5 HYDE PARK 5 SOUTH SHORE 5 WOODLAWN 5 WOODLAWN 5 GREATER GRAND CROSSING 5 GREATER GRAND CROSSING 5 SOUTH SHORE 5 SOUTH SHORE 5 SOUTH SHORE 5 SOUTH SHORE 5 WOODLAWN 5 WOODLAWN 5 WOODLAWN 5 WOODLAWN 5 WOODLAWN 6 SOUTH SHORE 5 SOUTH SHORE | Verified Verified Verified Partially Verified Unverified | | 9/25/1996 - 4/17/1985 - 6/6/1972 |
| 20-15-104-008-0000 20-23-413-014-0000 20-23-413-014-0000 20-23-220-018-0000 20-26-102-039-0000 20-26-102-039-0000 20-23-227-003-0000 20-23-217-003-0000 20-23-217-003-0000 20-26-402-008-0000 20-26-402-008-0000 20-26-402-008-0000 20-23-217-016-0000 20-23-220-017-0000 20-23-217-016-0000 20-23-227-034-0000 20-23-225-006-0000 20-23-212-010-0000 20-23-412-018-0000 20-23-412-018-0000 20-23-116-013-0000 20-23-122-004-0000 20-23-220-014-0000 20-23-220-014-0000 20-23-220-014-0000 20-23-220-014-0000 20-23-220-014-0000 20-23-220-014-0000 20-23-220-014-0000 20-23-220-014-0000 20-23-220-014-0000 20-23-220-014-0000 20-23-220-014-0000 20-23-220-014-0000 20-23-220-014-0000 20-23-220-014-0000 20-23-240-1010-0000 20-23-401-011-00000 20-24-24-28-004-0000 20-25-208-039-0000 20-26-121-015-0000 20-26-421-015-0000 20-23-412-019-0000 20-23-412-019-0000 20-23-412-019-0000 20-23-412-019-0000 | 5500 S UNIVERSITY AVE 1429 E 69TH ST 1525 E 66TH PL 1420 E MARQUETTE RD 7152 S ELLIS AVE 1449 E 69TH ST 1449 E 69TH ST 1449 E 69TH ST 1436 E 66TH PL 1310 E 76TH ST 1353 E 75TH ST 1414 E MARQUETTE RD 6541 S GREENWOOD AVE 1419 E 66TH PL 7700 S BLACKSTONE AVE 2212 E 71ST ST 1916 E 73RD ST 6939 S DORCHESTER AVE 6933 S DORCHESTER AVE 7105 S WOODLAWN AVE 1450 E MARQUETTE RD 1401 E MARQUETTE RD 1402 E MARQUETTE RD 1403 E MARQUETTE RD 1404 E MARQUETTE RD 1405 E MARQUETTE RD 1405 E MARQUETTE RD 1401 E MARQUETTE RD 1402 E MARQUETTE RD 1402 E MARQUETTE RD 1403 E MARQUETTE RD 1404 E MARQUETTE RD 1403 E 66TH PL 6736 S DORCHESTER AVE 1708 E 71ST ST 2200 E 71ST ST 6738 S DORCHESTER AVE 1708 S 71ST ST 6738 S DORCHESTER AVE 1708 S 71ST ST 6738 S DORCHESTER AVE 1739 S GREENWOOD AVE | Owned by City | PD 43 RT-4 RM-5 RM-5 RS-3 RT-4 RM-5 PD 984 B3-2 RS-3 RM-5 RT-4 RM-5 RT-4 RM-5 RT-4 RT-4 RT-4 RT-4 RT-5 RT-4 RT-5 RT-4 RT-4 RT-5 RT-4 RT-4 RT-4 RT-5 RT-4 RT-4 RT-4 RT-5 RT-4 RT-4 RT-5 RT-4 RT-5 RT-4 RT-4 RT-4 RT-5 RT-4 RT-5 RT-4 RT-4 RT-5 RT-5 RT-4 RT-4 RT-5 RT-7 RT-1 RT-1 RT-1 RT-1 RT-1 RT-1 RT-1 RT-1 | 5 HYDE PARK 5 SOUTH SHORE 5 WOODLAWN 5 WOODLAWN 5 GREATER GRAND CROSSING 5 SOUTH SHORE 5 WOODLAWN 5 SOUTH SHORE 6 SOUTH SHORE 7 SOUTH SHORE 7 SOUTH SHORE 8 SOUTH SHORE 9 SOUTH SHORE 9 SOUTH SHORE 1 SOUTH SHORE 1 SOUTH SHORE 5 SOUTH SHORE | Verified Verified Verified Partially Verified Unverified | | 9/25/1996 - 4/17/1985 - 6/6/1972 |
| 20-15-104-008-0000 20-23-413-0114-0000 20-23-1226-021-0000 20-23-226-021-0000 20-26-102-039-0000 20-26-102-039-0000 20-23-214-4003-0000 20-23-214-4003-0000 20-23-217-003-0000 20-26-401-019-0000 20-26-401-019-0000 20-26-401-0000 20-23-210-0000 20-23-117-016-0000 20-23-117-016-0000 20-23-117-016-0000 20-23-117-016-0000 20-23-117-016-0000 20-23-117-016-0000 20-23-117-016-0000 20-23-117-016-0000 20-23-117-016-0000 20-23-117-016-0000 20-23-117-016-0000 20-23-117-016-0000 20-23-117-016-0000 20-23-117-016-0000 20-23-117-016-0000 20-23-117-016-0000 20-23-117-016-0000 20-23-117-016-0000 20-23-117-016-0000 20-23-117-016-0000 20-23-117-016-0000 20-23-117-016-0000 20-23-117-016-0000 20-23-117-016-0000 20-23-117-016-0000 20-23-117-016-0000 20-23-117-010000 20-23-117-0000 20-23-117-0000 20-23-117-0000 20-23-117-0000 20-23-117-0000 20-23-117-0000 20-23-117-0000 20-23-117-0000 20-23-117-0000 20-23-117-0000 20-23-117-0000 | 5500 S UNIVERSITY AVE 1429 E 69TH ST 1525 E 66TH PL 1420 E MARQUETTE RD 7152 S ELUS AVE 1449 E 69TH ST 1440 E 69TH ST 1430 E 75TH ST 1353 E 75TH ST 1431 E 75TH ST 1414 E MARQUETTE RD 6541 S GREENWOOD AVE 1449 E 69TH PL 7700 S BLACKSTONE AVE 2212 E 71ST ST 1415 E 71ST ST 6939 S DORCHESTER AVE 6933 S DORCHESTER RD 1400 E MARQUETTE RD 1401 E MARQUETTE RD 1503 S WOODLAWN AVE 1450 E MARQUETTE RD 1401 E 73RD ST 6939 S DORCHESTER AVE 7105 S WOODLAWN AVE 1450 E MARQUETTE RD 1401 E MARQUETTE RD 1402 E MARQUETTE RD 1403 E 66TH PL 6736 S DORCHESTER AVE 1708 E 71ST ST 12000 E 71S | Owned by City | PD 43 RT-4 RM-5 RM-5 RS-3 RT-4 RM-5 PD 984 B3-2 RS-3 RM-5 RT-4 RM-5 RS-3 B1-3 RM-5 RT-4 RT-4 RS-3 RM-5 RT-4 RT-4 RS-3 RM-5 RT-4 RT-4 RT-4 RT-4 RT-4 RT-4 RT-4 RT-4 | 5 HYDE PARK 5 SOUTH SHORE 5 WOODLAWN 5 WOODLAWN 5 GREATER GRAND CROSSING 5 SOUTH SHORE 5 WOODLAWN 5 SOUTH SHORE 5 SOUTH SHORE 5 SOUTH SHORE 5 WOODLAWN 5 WOODLAWN 5 WOODLAWN 5 SOUTH SHORE 5 WOODLAWN 5 WOODLAWN 5 WOODLAWN 5 WOODLAWN 5 WOODLAWN 5 SOUTH SHORE | Verified Verified Verified Verified Unverified | | 9/25/1996 - 4/17/1985 - 6/6/1972 |
| 20-15-104-008-0000 20-23-413-0114-0000 20-23-413-0114-0000 20-23-226-021-0000 20-26-102-039-0000 20-26-102-039-0000 20-23-214-003-0000 20-23-217-03-0000 20-23-217-03-0000 20-26-401-019-0000 20-26-401-019-0000 20-26-421-002-0000 20-23-217-016-0000 20-23-217-016-0000 20-23-217-016-0000 20-23-217-016-0000 20-23-217-010-0000 20-23-217-010-0000 20-23-412-010-0000 20-23-412-010-0000 20-23-412-010-0000 20-23-212-010-0000 20-23-212-010-0000 20-23-212-010-0000 20-23-212-010-0000 20-23-212-010-0000 20-23-112-010-0000 20-23-112-010-0000 20-23-112-010-0000 20-23-112-010-0000 20-23-112-010-0000 20-23-112-010-0000 20-23-112-010-0000 20-23-112-010-0000 20-23-112-010-0000 20-23-112-010-0000 20-23-112-010-0000 20-23-112-010-0000 20-23-112-010-0000 20-23-112-010-0000 20-23-112-010-0000 20-23-112-010-0000 20-23-112-010-0000 20-23-112-010-0000 20-23-112-010-0000 20-23-112-010-0000 20-23-112-010-0000 20-23-112-010-0000 20-23-112-010-0000 20-23-112-010-0000 20-23-112-010-0000 20-23-112-010-0000 20-23-112-010-0000 20-23-112-010-0000 20-23-112-010-0000 20-23-112-010-0000 20-23-112-010-0000 20-23-112-010-0000 20-23-112-010-0000 20-23-112-010-0000 20-23-112-010-0000 20-23-112-010-0000 20-23-112-010-0000 20-23-112-010-0000 | 5500 S UNIVERSITY AVE 1429 E 69TH ST 1525 E 66TH PL 1420 E MARQUETTE RD 7154 S ELLIS AVE 1449 E 69TH ST 1408 E 66TH PL 1430 E 75TH ST 1438 E 75TH ST 1439 E 77TH ST 1431 E 77TH ST 1432 E 77TH ST 1432 E 77TH ST 1431 E 77TH ST 1432 E 77TH ST 1432 E 77TH ST 1431 E 77TH ST 1432 E 77TH ST 1432 E 77TH ST 1433 E 77TH ST 1434 E 77TH ST 1435 E 77TH ST 1436 E 77TH ST 1436 E 77TH ST 1437 E 77TH ST 1438 E 77TH ST 1438 E 77TH ST 1439 E 77TH ST 1430 E 77TH ST 1430 E 77TH ST 1431 E 77TH ST 1432 E 77TH ST 1433 E 77TH ST 1434 E 77TH ST 1435 E 77TH ST 1436 E 77TH ST 1436 E 77TH ST 1437 E 77TH ST 1438 E 77TH ST 1439 E 77TH ST 1439 E 77TH ST 1439 E 77TH ST 1430 E | Owned by City | PD 43 RT-4 RM-5 RM-5 RS-3 RT-4 RM-5 PD 984 B3-2 RS-3 RM-5 RT-4 RM-5 RS-3 B1-3 RM-5 RT-4 RT-4 RT-4 RT-4 RT-5 RT-4 RT-5 RT-4 RT-4 RT-5 RT-4 RT-6 RT-7 RT-1 RT-1 RT-1 RT-1 RT-1 RT-1 RT-1 RT-1 | 5 HYDE PARK 5 SOUTH SHORE 5 WOODLAWN 5 WOODLAWN 5 GREATER GRAND CROSSING 5 GREATER GRAND CROSSING 5 SOUTH SHORE 5 WOODLAWN 5 SOUTH SHORE | Verified Verified Verified Partially Verified Unverified Verified Verified Verified | | 9/25/1996 - 4/17/1985 - 6/6/1972 |
| 20-15-104-008-0000 20-23-413-014-0000 20-23-413-014-0000 20-23-220-018-0000 20-26-102-039-0000 20-26-102-039-0000 20-23-227-003-0000 20-23-217-003-0000 20-23-217-003-0000 20-26-402-008-0000 20-26-402-008-0000 20-26-402-008-0000 20-23-217-016-0000 20-23-220-017-0000 20-23-217-016-0000 20-23-220-017-0000 20-23-2118-010-0000 20-23-2118-010-0000 20-23-412-018-0000 20-23-412-018-0000 20-23-412-018-0000 20-23-220-018-0000 20-23-220-018-0000 20-23-220-018-0000 20-23-220-018-0000 20-23-220-018-0000 20-23-220-018-0000 20-23-220-018-0000 20-23-220-018-0000 20-23-220-018-0000 20-23-220-018-0000 20-23-220-018-0000 20-23-220-018-0000 20-23-220-018-0000 20-23-220-018-0000 20-23-220-018-0000 20-23-220-018-0000 20-23-220-018-0000 20-23-220-018-0000 20-23-220-018-0000 20-23-240-1010-0000 20-23-401-011-00000 20-23-401-011-00000 20-23-24-12-019-0000 20-23-226-005-0000 20-23-226-005-0000 20-23-226-005-0000 20-23-226-005-0000 | 5500 S UNIVERSITY AVE 1429 E 697TH ST 1525 E 667TH PL 1420 E MARQUETTE RD 7152 S ELLIS AVE 7154 S ELLIS AVE 1449 E 697TH ST 1430 E 757TH ST 1430 E 757TH ST 1430 E 757TH ST 1431 E 757TH ST 1431 E 757TH ST 1431 E 757TH ST 1432 E 715T ST 1434 E 667TH PL 1431 E 667TH PL 1431 E 757TH ST 1441 E MARQUETTE RD 6541 S GREENWOOD AVE 1419 E 667TH PL 1419 E 667TH PL 1425 E MARQUETTE RD 1916 E 73RD ST 6939 S DORCHESTER AVE 6933 S DORCHESTER AVE 1405 E MARQUETTE RD 1442 E MARQUETTE RD 1443 E 667TH PL 6736 S DORCHESTER AVE 1708 E 71ST ST 12000 E 71ST ST 6738 S DORCHESTER AVE 1744 S MERRILL AVE 7339 S GREENWOOD AVE 1441 E 77TH ST 6935 S DORCHESTER AVE 6411 S BLACKSTONE AVE 6411 S BLACKSTONE AVE | Owned by City | PD 43 RT-4 RM-5 RM-5 RS-3 RT-4 RM-5 RS-3 RT-4 RM-5 RS-3 RM-5 RT-4 RM-5 RT-4 RM-5 RT-4 RT-4 RT-4 RT-4 RT-5 RT-4 RT-5 RT-4 RT-4 RT-7 RT-7 RT-8 RT-8 RT-9 RT-9 RT-1 | 5 HYDE PARK 5 SOUTH SHORE 5 WOODLAWN 5 WOODLAWN 5 GREATER GRAND CROSSING 5 GREATER GRAND CROSSING 5 SOUTH SHORE 5 SOUTH SHORE 5 SOUTH SHORE 5 WOODLAWN 5 WOODLAWN 5 WOODLAWN 5 WOODLAWN 6 WOODLAWN 6 SOUTH SHORE 5 SOUTH SHORE 5 SOUTH SHORE 5 SOUTH SHORE 6 SOUTH SHORE 6 SOUTH SHORE 7 SOUTH SHORE 8 SOUTH SHORE 9 SOUTH SHORE 9 SOUTH SHORE 10 SOUTH SHORE | Verified Verified Verified Partially Verified Unverified Verified Unverified Verified Verified Verified Verified Verified | | 9/25/1996 - 4/17/1985 - 6/6/1972 |
| 20-15-104-008-0000 20-23-413-011-0000 20-23-122-0118-0000 20-26-102-039-0000 20-26-102-039-0000 20-23-212-018-0000 20-23-214-4003-0000 20-23-214-4003-0000 20-23-21-102-0000 20-23-21-102-0000 20-23-21-102-0000 20-23-21-102-0000 20-23-21-0000 20-23-117-016-0000 20-23-117-016-0000 20-23-117-016-0000 20-23-117-016-0000 20-23-117-016-0000 20-23-117-016-0000 20-23-117-016-0000 20-23-117-016-0000 20-23-117-016-0000 20-23-117-016-0000 20-23-117-016-0000 20-23-117-016-0000 20-23-117-016-0000 20-23-117-016-0000 20-23-117-016-0000 20-23-117-016-0000 20-23-117-016-0000 20-23-117-016-0000 20-23-117-016-0000 20-23-117-016-0000 20-23-117-016-0000 20-23-117-016-0000 20-23-117-016-0000 20-23-117-016-0000 20-23-117-016-0000 20-23-117-016-0000 20-23-117-016-0000 20-23-117-016-0000 20-23-117-016-0000 20-23-117-016-0000 20-23-117-016-0000 20-23-117-016-0000 20-23-117-0000 20-23-117-0000 20-23-117-0000 20-23-117-0000 20-23-117-0000 20-23-117-0000 20-23-117-0000 20-23-117-0000 20-23-117-0000 20-23-117-0000 20-23-117-0000 20-23-117-0000 20-23-117-0000 20-23-117-0000 20-23-117-0000 20-23-117-0000 20-23-117-0000 20-23-117-0000 20-23-117-0000 20-23-117-0000 20-23-117-0000 20-23-117-0000 20-23-117-0000 20-23-117-0000 20-23-117-0000 | 5500 S UNIVERSITY AVE 1429 E 69TH ST 1525 E 66TH PL 1420 E MARQUETTE RD 7152 S ELUS AVE 1449 E 69TH ST 1408 E 66TH PL 1408 E 66TH PL 14108 E 66TH PL 14108 E 66TH PL 14108 E 66TH PT 14108 E 66TH ST 14108 E 75TH ST 1414 E MARQUETTE RD 1419 E 66TH PL 1410 E 73RD ST 1414 E MARQUETTE RD 1416 E 73RD ST 1414 E 71ST ST 1414 E MARQUETTE RD 1415 E MARQUETTE RD 1416 E 73RD ST 1416 E 73RD ST 1416 E 73RD ST 1417 E 71ST ST 1418 E 71ST 1418 E 71ST ST 1418 E 71ST ST 1418 E 71ST ST 1418 E 71ST ST 1 | Owned by City | PD 43 RT-4 RM-5 RM-5 RS-3 RT-4 RM-5 PD 984 B3-2 RS-3 RT-4 RM-5 RT-4 RM-5 RS-3 B1-3 RM-5 RT-4 RT-4 RS-3 RM-5 RT-4 RT-4 RS-3 RM-5 RT-4 RT-4 RT-4 RS-3 RM-5 RT-4 RT-4 RT-4 RT-5 RM-5 RT-4 RT-4 RT-5 RM-5 RT-4 RT-4 RT-4 RT-5 RM-5 RT-4 RT-4 RT-4 RT-5 RM-5 RM-5 RT-4 RT-4 RT-4 RT-5 RM-5 RM-5 RM-5 RT-4 RT-4 RT-4 RT-4 RT-5 RM-5 RM-5 RT-4 RT-4 RT-4 RT-4 RT-4 RT-4 RT-4 RT-4 | 5 HYDE PARK 5 SOUTH SHORE 5 WOODLAWN 5 WOODLAWN 5 GREATER GRAND CROSSING 5 SOUTH SHORE 5 WOODLAWN 5 SOUTH SHORE 5 SOUTH SHORE 5 SOUTH SHORE 5 WOODLAWN 5 WOODLAWN 5 SOUTH SHORE 6 SOUTH SHORE 5 SOUTH SHORE 6 SOUTH | Verified Verified Verified Verified Unverified | | 9/25/1996 - 4/17/1985 - 6/6/1972 |
| 20-15-104-008-0000 20-23-413-0114-0000 20-23-413-0114-0000 20-23-226-021-0000 20-26-102-039-0000 20-26-102-039-0000 20-23-214-003-0000 20-23-217-03-0000 20-23-217-03-0000 20-26-401-019-0000 20-26-401-019-0000 20-26-421-002-0000 20-23-217-016-0000 20-23-227-034-0000 20-23-227-034-0000 20-23-227-034-0000 20-23-217-010-0000 20-23-412-009-0000 20-23-412-009-0000 20-23-412-010-0000 20-23-212-00000 20-23-212-00000 20-23-212-00000 20-23-212-00000 20-23-212-00000 20-23-122-00000 20-23-122-00000 20-23-121-00000 20-23-121-010-0000 20-23-121-010-0000 20-23-121-010-0000 20-23-121-010-0000 20-23-121-010-0000 20-23-121-010-0000 20-23-121-010-0000 20-23-121-010-0000 20-23-121-010-0000 20-23-121-010-0000 20-23-121-010-0000 20-23-121-010-0000 20-23-121-010-0000 20-23-121-010-0000 20-23-121-010-0000 20-23-121-010-0000 20-23-121-010-0000 20-23-121-010-0000 20-23-121-010-0000 20-23-121-010-0000 20-23-121-010-0000 20-23-121-010-0000 20-23-121-010-0000 20-23-121-010-0000 20-23-121-010-0000 20-23-121-010-0000 20-23-121-010-0000 20-23-121-010-0000 20-23-121-010-0000 20-23-121-010-0000 20-23-121-010-0000 20-23-121-010-0000 20-23-121-010-0000 20-23-121-010-0000 20-23-121-010-0000 20-23-121-010-0000 20-23-121-010-0000 20-23-121-010-0000 20-23-121-010-0000 20-23-121-010-0000 20-23-121-010-0000 20-23-121-010-0000 20-23-121-010-0000 20-23-121-010-0000 | 5500 S UNIVERSITY AVE 1429 E 69TH ST 1525 E 66TH PL 1420 E MARQUETTE RD 7154 S ELLIS AVE 1449 E 69TH ST 1408 E 66TH PL 1430 E 75TH ST 1438 E 75TH ST 1439 E 77TH ST 1430 S BLACKSTONE AVE 1450 E MARQUETTE RD 1450 S WOODLAWN AVE 1450 E MARQUETTE RD 1403 E 66TH PL 6736 S DORCHESTER AVE 1404 E MARQUETTE RD 1403 E 66TH PL 6736 S DORCHESTER AVE 1408 E 71ST ST 1200 E 71ST ST 121ST ST 12 | Owned by City | PD 43 RT-4 RM-5 RM-5 RS-3 RT-4 RM-5 PD 984 B3-2 RS-3 RM-5 RT-4 RM-5 RS-3 B1-3 RM-5 RT-4 RT-4 RT-4 RT-4 RT-5 RT-4 RT-5 RT-4 RT-4 RT-5 RT-4 RT-4 RT-7 RT-4 RT-8 RT-1 RT-4 RT-1 RT-1 RT-1 RT-1 RT-1 RT-1 RT-1 RT-1 | 5 HYDE PARK 5 SOUTH SHORE 5 WOODLAWN 5 WOODLAWN 5 GREATER GRAND CROSSING 5 GREATER GRAND CROSSING 5 SOUTH SHORE 5 WOODLAWN 5 WOODLAWN 5 WOODLAWN 5 WOODLAWN 5 WOODLAWN 5 WOODLAWN 5 SOUTH SHORE 6 SOUTH SHORE | Verified Verified Verified Partially Verified Unverified | | 9/25/1996 - 4/17/1985 - 6/6/1972 |
| 20-15-104-008-0000 20-23-413-014-0000 20-23-413-014-0000 20-23-220-018-0000 20-26-102-039-0000 20-26-102-039-0000 20-23-217-003-0000 20-23-217-003-0000 20-23-217-003-0000 20-26-402-0000 20-26-402-0000 20-26-402-0000 20-23-217-016-0000 20-23-227-034-0000 20-23-227-034-0000 20-23-225-006-0000 20-23-218-0000 20-23-218-0000 20-23-412-018-0000 20-23-412-018-0000 20-23-412-018-0000 20-23-220-019-0000 20-23-220-019-0000 20-23-220-019-0000 20-23-220-019-0000 20-23-220-019-0000 20-23-220-019-0000 20-23-220-019-0000 20-23-220-019-0000 20-23-220-019-0000 20-23-210-010-0000 20-23-210-010-0000 20-23-210-010-0000 20-23-210-010-0000 20-23-210-010-0000 20-23-210-010-0000 20-23-210-010-0000 20-23-210-010-0000 20-23-210-010-0000 20-23-210-010-0000 20-23-210-010-0000 20-23-210-010-0000 20-23-210-010-0000 20-23-204-007-0000 20-23-204-007-0000 20-23-204-007-0000 20-23-204-007-0000 20-23-204-007-0000 20-23-204-007-0000 20-23-204-007-0000 20-23-204-007-0000 20-25-202-204-0000 20-25-202-204-0000 20-25-202-204-0000 20-25-202-204-0000 20-25-202-204-0000 20-25-202-204-0000 20-25-202-204-0000 20-25-202-204-0000 20-26-421-001-0000 | 5500 S UNIVERSITY AVE 1429 E 697H ST 1525 E 667TH PL 1420 E MARQUETTE RD 7152 S ELLIS AVE 7154 S ELLIS AVE 1449 E 697H ST 1408 E 667TH PL 1310 E 767TH ST 1333 E 757TH ST 1439 E 777TH ST 1439 E 777TH ST 1431 E 77TH ST 1431 E 77TH ST 1431 E 77TH ST 1432 E 71ST ST 1425 E MARQUETTE RD 6541 S GREENWOOD AVE 1419 E 667TH PL 1700 S BLACKSTONE AVE 2212 E 71ST ST 1425 E MARQUETTE RD 1916 E 73RD ST 6939 S DORCHESTER AVE 6933 S DORCHESTER AVE 1405 E MARQUETTE RD 1442 E MARQUETTE RD 1443 E 667TH PL 6736 S DORCHESTER AVE 1708 E 71ST ST 2200 E 71ST ST 6738 S DORCHESTER AVE 1744 S MERRILL AVE 1744 S MERRILL AVE 1743 S DORCHESTER AVE 16415 S BLACKSTONE AVE 1512 E MARQUETTE RD 1708 S BLACKSTONE AVE 1713 S PACKTON AVE 1133 S PACKTON AVE 1133 S PACKTON AVE 1133 S PACKTON AVE | Owned by City | PD 43 RT-4 RM-5 RM-5 RS-3 RT-4 RM-5 RS-3 RT-4 RM-5 RS-3 RM-5 RT-4 RM-5 RT-4 RM-5 RS-3 B1-3 RM-5 RT-4 RT-4 RT-4 RT-4 RT-5 RT-4 RT-5 RT-4 RT-4 RT-4 RT-5 RM-5 RT-4 RT-4 RT-4 RT-5 RT-4 RT-4 RT-4 RT-5 RT-4 RT-5 RT-4 RT-4 RT-4 RT-4 RT-5 RT-4 RT-4 RT-5 RT-5 RT-4 RT-7 RT-1 RT-1 RT-1 RT-1 RT-1 RT-1 RT-1 RT-1 | 5 HYDE PARK 5 SOUTH SHORE 5 WOODLAWN 5 WOODLAWN 5 GREATER GRAND CROSSING 5 GREATER GRAND CROSSING 5 SOUTH SHORE 5 SOUTH SHORE 5 SOUTH SHORE 5 SOUTH SHORE 5 WOODLAWN 5 WOODLAWN 5 WOODLAWN 6 WOODLAWN 6 WOODLAWN 6 SOUTH SHORE 6 SOUTH SHORE 7 SOUTH SHORE 8 SOUTH SHORE 9 SOUTH SHORE 10 SOUTH SHORE 11 SHORE 11 SHORE 12 SOUTH SHORE 13 SOUTH SHORE 14 SOUTH SHORE 15 SOUTH SHORE | Verified Verified Verified Partially Verified Unverified | | 9/25/1996 - 4/17/1985 - 6/6/1972 |
| 20-15-104-008-0000 20-23-413-011-0000 20-23-122-0118-0000 20-26-102-039-0000 20-26-102-039-0000 20-23-212-018-0000 20-23-414-003-0000 20-23-414-003-0000 20-23-414-003-0000 20-26-401-019-0000 20-26-401-019-0000 20-23-210-0000 20-23-117-016-0000 20-23-117-016-0000 20-23-117-016-0000 20-23-117-016-0000 20-23-117-016-0000 20-23-117-016-0000 20-23-117-016-0000 20-23-117-016-0000 20-23-117-016-0000 20-23-117-016-0000 20-23-117-016-0000 20-23-117-016-0000 20-23-117-016-0000 20-23-117-016-0000 20-23-117-016-0000 20-23-117-016-0000 20-23-117-016-0000 20-23-117-016-0000 20-23-117-016-0000 20-23-117-016-0000 20-23-117-016-0000 20-23-117-016-0000 20-23-117-016-0000 20-23-117-016-0000 20-23-117-016-0000 20-23-117-016-0000 20-23-117-016-0000 20-23-117-016-0000 20-23-117-016-0000 20-23-117-016-0000 20-23-117-016-0000 20-23-117-016-0000 20-23-117-016-0000 20-23-117-016-0000 20-23-117-016-0000 20-23-117-016-0000 20-23-117-016-0000 20-23-117-016-0000 20-26-117-016-0000 20-26-117-016-0000 20-26-117-016-0000 20-26-117-016-0000 20-26-117-016-0000 20-26-117-016-0000 20-26-117-016-0000 20-26-117-016-0000 20-26-117-016-0000 20-26-117-016-0000 20-26-117-016-0000 20-26-117-016-0000 20-26-117-016-0000 20-26-117-016-0000 20-26-117-016-0000 20-26-117-016-0000 20-26-117-016-0000 20-26-117-016-0000 20-26-117-016-0000 20-26-117-016-0000 20-26-117-016-0000 20-26-117-016-0000 20-26-117-016-0000 20-26-117-016-0000 20-26-117-016-0000 20-26-117-016-0000 20-26-117-016-0000 20-26-117-016-0000 20-26-117-016-0000 20-26-117-016-0000 20-26-117-016-0000 20-26-117-016-0000 20-26-117-016-0000 20-26-117-016-0000 20-26-117-016-0000 20-26-117-016-0000 20-26-117-016-0000 20-26-117-016-0000 20-26-117-016-0000 20-26-117-016-0000 20-26-117-016-0000 20-26-117-016-0000 20-26-117-016-0000 20-26-117-016-0000 20-26-117-016-0000 20-26-117-016-0000 20-26-117-016-0000 20-26-117-016-0000 20-26-117-016-0000 20-26-117-016-0000 20-26-117-016-0000 | 5500 S UNIVERSITY AVE 1429 E 69TH ST 1525 E 66TH PL 1420 E MARQUETTE RD 7152 S ELLIS AVE 1449 E 69TH ST 1408 E 66TH PL 1408 E 66TH PL 14108 E 66TH PL 14108 E 66TH PL 14108 E 66TH PL 14109 E 7TH ST 1414 E MARQUETTE RD 1419 E 66TH PL 14700 S BLACKSTONE AVE 2212 E 71ST ST 1412 E MARQUETTE RD 1916 E 73RD ST 16939 S DORCHESTER AVE 1903 S DORCHESTER AVE 1405 E MARQUETTE RD 1404 E MARQUETTE RD 1404 E MARQUETTE RD 1405 E MARQUETTE RD 1407 E MARQUETTE RD 1408 S DEXEL AVE 1450 E MARQUETTE RD 1408 E MARQUETTE RD 1401 E MARQUETTE RD 1402 E MARQUETTE RD 1403 E SORCHESTER AVE 1405 E MARQUETTE RD 1404 E MARQUETTE RD 1405 S DORCHESTER AVE 1406 E MARQUETTE RD 1407 E MARQUETTE RD 1408 S ORECHESTER AVE 1408 E MARQUETTE RD 1408 S ORCHESTER AVE 1408 E 71ST ST 12000 E 71ST ST 1400 E 71ST ST 1418 E 71ST 14 | Owned by City | PD 43 RT-4 RM-5 RM-5 RS-3 RT-4 RM-5 PD 984 B3-2 RS-3 RT-4 RM-5 RS-3 B1-3 RM-5 RT-4 RM-5 RT-4 RT-4 RS-3 RM-5 RT-4 RT-4 RS-3 RM-5 RT-4 RT-4 RT-4 RS-3 RM-5 RT-4 RT-4 RT-5 RM-5 RM-5 RT-4 RT-4 RM-5 RM-5 RM-5 RM-5 RM-5 RM-5 RM-5 RM-5 | 5 HYDE PARK 5 SOUTH SHORE 5 WOODLAWN 5 WOODLAWN 5 GREATER GRAND CROSSING 5 SOUTH SHORE 5 WOODLAWN 5 SOUTH SHORE | Verified Verified Verified Verified Unverified | | 9/25/1996 - 4/17/1985 - 6/6/1972 - |
| 20-15-104-008-0000 20-23-413-0114-0000 20-23-1226-021-0000 20-23-220-018-0000 20-26-102-039-0000 20-26-102-039-0000 20-23-214-003-0000 20-23-217-003-0000 20-23-217-003-0000 20-26-401-019-0000 20-26-401-019-0000 20-23-210-017-0000 20-23-217-016-0000 20-23-220-017-0000 20-23-227-034-0000 20-23-227-034-0000 20-23-227-034-0000 20-23-412-009-0000 20-23-412-009-0000 20-23-412-019-0000 20-23-412-019-0000 20-23-212-019-0000 20-23-212-019-0000 20-23-212-019-0000 20-23-212-019-0000 20-23-212-019-0000 20-23-212-019-0000 20-23-212-019-0000 20-23-401-011-0000 20-23-401-011-0000 20-23-401-011-0000 20-23-401-011-0000 20-23-401-011-0000 20-23-401-011-0000 20-23-204-009-0000 20-23-204-0000 20-23-204-0000 20-23-204-0000 20-23-204-0000 20-23-204-0000 20-23-204-0000 20-23-204-0000 20-23-204-0000 20-23-204-0000 20-23-204-0000 20-23-204-0000 20-23-204-0000 20-23-204-0000 20-23-204-0000 20-23-204-0000 20-23-204-0000 20-23-204-0000 20-23-204-0000 20-23-204-0000 20-23-204-0000 20-23-204-0000 20-23-204-0000 20-23-204-0000 20-23-204-0000 20-23-204-0000 20-23-204-0000 20-23-204-0000 20-23-204-0000 20-23-204-0000 20-23-204-0000 20-23-204-0000 20-23-204-0000 20-23-204-0000 20-23-204-0000 20-23-204-0000 20-23-204-0000 20-23-204-0000 20-23-204-0000 20-23-204-0000 20-23-204-0000 20-23-204-0000 20-23-204-0000 20-23-204-0000 20-23-204-0000 20-23-204-0000 20-23-204-0000 20-23-204-0000 20-23-204-0000 20-23-204-0000 20-23-204-0000 20-23-204-0000 20-23-204-0000 20-23-204-0000 20-23-204-0000 20-23-204-0000 20-23-204-0000 20-23-204-0000 20-23-204-0000 20-23-204-0000 20-23-204-0000 20-23-204-0000 20-23-204-0000 20-23-204-0000 20-23-204-0000 20-23-204-0000 20-23-204-0000 20-23-204-0000 20-23-204-0000 20-23-204-0000 20-23-204-0000 20-23-204-0000 20-23-204-0000 20-23-204-0000 20-23-204-0000 20-23-204-0000 20-23-204-0000 20-23-204-0000 20-23-204-0000 20-23-204-0000 20-23-204-0000 20-23-204-0000 20-23-204-0000 20-23-204-0000 20-23-204-0000 20-23-204-0000 20-23-204-0000 20-23-204-0000 20-23-204-0000 20-23-204-0000 | 5500 S UNIVERSITY AVE 1429 E 69TH ST 1525 E 66TH PL 1420 E MARQUETTE RD 7154 S ELLIS AVE 1449 E 69TH ST 1408 E 66TH PL 1410 E 69TH ST 1408 E 66TH PL 1410 E 69TH ST 1408 E 66TH PL 1410 E 77TH ST 1439 E 66TH PL 7700 S BLACKSTONE AVE 2212 E 71ST ST 1491 E 66TH PL 7700 S BLACKSTONE AVE 2212 E 71ST ST 1491 E 67TH RD 1916 E 73RD ST 6939 S DORCHESTER AVE 6933 S DORCHESTER AVE 7105 S WOODLAWN AVE 1450 E MARQUETTE RD 1405 E MARQUETTE RD 1405 E MARQUETTE RD 1404 E MARQUETTE RD 1404 E MARQUETTE RD 1405 E SODRCHESTER AVE 1400 E MARQUETTE RD 1401 E MARQUETTE RD 1402 E MARQUETTE RD 1403 E 66TH PL 6736 S DORCHESTER AVE 1708 E 71ST ST 2200 E 71ST ST 2200 E 71ST ST 2200 E 71ST ST 2200 E 71ST ST 239 S GREENWOOD AVE 1441 E 77TH ST 239 S GREENWOOD AVE 1441 E 77TH ST 1935 S DORCHESTER AVE 6857 S DORCHESTER AVE 6857 S DORCHESTER AVE 6857 S DORCHESTER AVE 6857 S DORCHESTER AVE 1431 E BLACKSTONE AVE 1132 S SOUTH CHICAGO AVE 1433 E 77TH ST 7051 S KIMBARK AVE 6751 S SOUTH CHICAGO AVE | Owned by City | PD 43 RT-4 RM-5 RM-5 RS-3 RT-4 RM-5 PD 984 B3-2 RS-3 RM-5 RT-4 RM-5 RS-3 B1-3 RM-5 RT-4 RT-4 RT-4 RT-4 RT-5 RT-4 RT-4 RT-4 RT-5 RT-4 RT-4 RT-7 RT-4 RT-8 RT-1 RT-1 RT-1 RT-1 RT-1 RT-1 RT-1 RT-1 | 5 HYDE PARK 5 SOUTH SHORE 5 WOODLAWN 5 WOODLAWN 5 GREATER GRAND CROSSING 5 GREATER GRAND CROSSING 5 SOUTH SHORE 5 WOODLAWN 5 SOUTH SHORE 5 WOODLAWN 5 WOODLAWN 5 WOODLAWN 5 WOODLAWN 5 WOODLAWN 5 SOUTH SHORE 6 SEATER GRAND CROSSING 6 SOUTH SHORE 6 GREATER GRAND CROSSING 6 SOUTH SHORE 6 SOUTH SHORE 6 SOUTH SHORE 6 GREATER GRAND CROSSING 6 SOUTH SHORE | Verified Verified Verified Partially Verified Unverified | | 9/25/1996 - 4/17/1985 - 6/6/1972 - |
| 20-15-104-008-0000 20-23-413-0114-0000 20-23-1226-021-0000 20-23-220-018-0000 20-26-102-039-0000 20-23-210-0000 20-23-214-003-0000 20-23-217-03-0000 20-26-401-019-0000 20-23-217-0000 20-23-217-0000 20-23-210-0000 20-23-117-016-0000 20-23-117-016-0000 20-23-117-016-0000 20-23-117-016-0000 20-23-117-016-0000 20-23-117-016-0000 20-23-117-016-0000 20-23-117-016-0000 20-23-117-016-0000 20-23-117-016-0000 20-23-117-016-0000 20-23-117-016-0000 20-23-117-016-0000 20-23-116-013-0000 20-23-116-013-0000 20-23-116-013-0000 20-23-116-013-0000 20-23-116-013-0000 20-23-116-013-0000 20-23-116-013-0000 20-23-116-013-0000 20-23-116-013-0000 20-23-116-013-0000 20-23-116-013-0000 20-23-116-013-0000 20-23-116-010-0000 20-23-116-010-0000 20-23-116-010-0000 20-23-116-010-0000 20-23-116-010-0000 20-23-116-010-0000 20-23-116-010-0000 20-23-116-010-0000 20-23-116-010-0000 20-23-116-010-0000 20-23-116-010-0000 20-23-116-010-0000 20-23-116-010-0000 20-23-116-010-0000 20-23-116-010-0000 20-23-116-010-0000 20-23-116-010-0000 20-23-110-0000 20-23-110-0000 20-23-110-0000 20-23-110-0000 20-23-110-0000 20-23-110-0000 20-23-110-0000 20-23-110-0000 20-23-110-0000 20-23-110-0000 20-23-110-0000 20-23-110-0000 20-23-110-0000 20-23-110-0000 20-23-110-0000 20-23-110-0000 20-23-110-0000 20-23-110-0000 20-23-110-0000 20-23-110-0000 20-23-110-0000 20-23-110-0000 20-23-110-0000 20-23-110-0000 20-23-110-0000 20-23-110-0000 20-23-110-0000 20-23-110-0000 20-23-110-0000 20-23-110-0000 20-23-110-0000 20-23-110-0000 20-23-110-0000 20-23-110-0000 20-23-110-0000 20-23-110-0000 20-23-110-0000 20-23-110-0000 20-23-110-0000 20-23-110-0000 20-23-110-0000 20-23-110-0000 20-23-110-0000 20-23-110-0000 20-23-110-0000 20-23-110-0000 20-23-110-0000 20-23-110-0000 20-23-110-0000 20-23-110-0000 20-23-110-0000 20-23-110-0000 | 5500 S UNIVERSITY AVE 1429 E 69TH ST 1525 E 66TH PL 1420 E MARQUETTE RD 7152 S ELLIS AVE 1449 E 69TH ST 1440 E 69TH ST 1440 E 69TH ST 1431 E 75TH ST 1353 E 75TH ST 1353 E 75TH ST 1414 E MARQUETTE RD 6541 S GREENWOOD AVE 1419 E 66TH PL 7700 S BLACKSTONE AVE 2212 E 71ST ST 1916 E 73RD ST 6939 S DORCHESTER AVE 6933 S DORCHESTER RD 6540 S GREENWOOD AVE 1440 E MARQUETTE RD 1916 E 73RD ST 6939 S DORCHESTER RVE 6933 S DORCHESTER RVE 7105 S WOODLAWN AVE 1450 E MARQUETTE RD 1402 E MARQUETTE RD 1402 E MARQUETTE RD 1403 E 66TH PL 6736 S DORCHESTER AVE 1708 S ORECHESTER AVE 1708 S ORECHESTER RVE 1708 S ORECHESTER RVE 1708 S ORGENESTER RVE 1708 S DORCHESTER RVE 1708 S DORCHESTER RVE 1708 S DORCHESTER RVE 1718 S DORCHESTER RVE 1721 S DERCHESTER RVE 1721 S BLACKSTONE AVE 1132 S SOUTH CHICAGO AVE 1133 E 77TH ST 17051 S KIMBARK AVE 6713 S OUTH CHICAGO AVE 1433 E 77TH ST | Owned by City | PD 43 RT-4 RM-5 RM-5 RS-3 RT-4 RM-5 PD 984 B3-2 RS-3 RM-5 RT-4 RM-5 RS-3 RM-5 RT-4 RT-4 RS-3 RM-5 RM-5 RM-5 RM-5 RM-5 RM-5 RM-5 RM-5 | 5 HYDE PARK 5 SOUTH SHORE 5 WOODLAWN 5 WOODLAWN 5 GREATER GRAND CROSSING 5 SOUTH SHORE 5 WOODLAWN 5 SOUTH SHORE 5 GREATER GRAND CROSSING 5 SOUTH SHORE 5 GREATER GRAND CROSSING 5 SOUTH SHORE 5 GREATER GRAND CROSSING 5 SOUTH SHORE | Verified Verified Verified Verified Unverified | | 9/25/1996 - 4/17/1985 - 6/6/1972 |
| 20-15-104-008-0000 20-23-413-0114-0000 20-23-1226-021-0000 20-23-220-018-0000 20-26-102-039-0000 20-26-102-039-0000 20-23-414-003-0000 20-23-414-003-0000 20-23-217-003-0000 20-26-401-019-0000 20-26-401-019-0000 20-23-210-0000 20-23-210-0000 20-23-2117-016-0000 20-23-217-034-0000 20-23-217-034-0000 20-23-217-034-0000 20-23-217-034-0000 20-23-217-034-0000 20-23-217-034-0000 20-23-412-006-0000 20-23-412-006-0000 20-23-412-006-0000 20-23-210-0000 20-23-210-0000 20-23-210-0000 20-23-210-0000 20-23-210-0000 20-23-210-0000 20-23-210-0000 20-23-210-0000 20-23-210-0000 20-23-210-0000 20-23-210-0000 20-23-210-0000 20-23-210-0000 20-23-210-0000 20-23-210-0000 20-23-210-0000 20-23-210-0000 20-23-210-0000 20-23-210-0000 20-23-210-0000 20-23-410-0000 20-23-410-0000 20-23-410-0000 20-23-410-0000 20-23-410-0000 20-23-410-0000 20-23-20-0000 20-26-411-00000 20-26-411-00000 20-26-411-00000 20-26-411-00000 20-26-411-00000 20-26-411-00000 20-26-411-00000 20-26-411-00000 20-26-411-00000 20-26-411-00000 20-26-411-00000 20-26-411-00000 20-26-411-00000 20-26-411-00000 20-26-411-00000 20-26-411-00000 20-26-411-00000 20-26-411-00000 20-26-411-00000 20-26-411-00000 20-26-411-00000 20-26-411-00000 20-26-411-00000 20-26-411-00000 20-26-411-00000 20-26-411-00000 20-26-411-00000 20-26-411-00000 20-26-411-00000 20-26-411-00000 20-26-411-00000 | 5500 S UNIVERSITY AVE 1429 E 69TH ST 1525 E 66TH PL 1420 E MARQUETTE RD 7152 S ELLIS AVE 1449 E 69TH ST 1408 E 66TH PL 1410 E 69TH ST 1408 E 66TH PL 1410 E 69TH ST 1408 E 66TH PL 1410 E 71TH ST 1414 E MARQUETTE RD 1419 E 69TH ST 1414 E MARQUETTE RD 1419 E 69TH ST 1414 E MARQUETTE RD 1419 E 66TH PL 1700 S BLACKSTONE AVE 2212 E 71ST ST 1419 E 66TH PL 1700 S BLACKSTONE AVE 2212 E 71ST ST 1493 E 67TH ST 1405 E MARQUETTE RD 1916 E 73RD ST 1493 S DORCHESTER AVE 1405 E MARQUETTE RD 1405 E MARQUETTE RD 1405 E MARQUETTE RD 1406 E MARQUETTE RD 1401 E MARQUETTE RD 1402 E MARQUETTE RD 1403 E 66TH PL 1405 E MARQUETTE RD 1403 E 66TH PL 1406 E MARQUETTE RD 1403 E 66TH PL 1406 E 71ST ST 12000 E 71ST ST 1403 E SORCHESTER AVE 1404 E MARQUETTE RD 1403 E 50SCHESTER AVE 1404 E MARQUETTE RD 1405 S DORCHESTER AVE 1418 E RACKSTONE AVE 1521 E MARQUETTE RD 1408 S BACKSTONE AVE 1521 E MARQUETTE RD 1408 S BACKSTONE AVE 1521 E MARQUETTE RD 1408 S BLACKSTONE AVE 1433 E 77TH ST 1501 S KIMBARK AVE 1671 S SOUTH CHICAGO AVE 1409 S BLACKSTONE AVE 1628 S STONY ISLAND AVE 1628 S STONY ISLAND AVE | Owned by City | PD 43 RT-4 RM-5 RM-5 RS-3 RT-4 RM-5 PD 984 B3-2 RS-3 RT-4 RM-5 RS-3 B1-3 RM-5 RT-4 RT-4 RS-3 RT-4 RT-4 RS-3 RM-5 RT-4 RT-4 RS-3 RM-5 RT-4 RT-4 RT-5 RM-5 RM-5 RT-4 RT-4 RT-5 RM-5 RM-5 RM-5 RT-4 RT-4 RT-5 RM-5 RM-5 RM-5 RM-5 RM-5 RM-5 RM-5 RM | 5 HYDE PARK 5 SOUTH SHORE 5 WOODLAWN 5 WOODLAWN 5 GREATER GRAND CROSSING 5 GREATER GRAND CROSSING 5 SOUTH SHORE 5 WOODLAWN 5 WOODLAWN 5 WOODLAWN 5 WOODLAWN 5 WOODLAWN 5 WOODLAWN 5 SOUTH SHORE 6 WOODLAWN 6 WOODLAWN 7 WOODLAWN 7 WOODLAWN 8 WOODLAWN 8 WOODLAWN 9 WOODLAWN 10 WOODLAWN | Verified Verified Verified Partially Verified Unverified | | 9/25/1996 - 4/17/1985 - 6/6/1972 - 11/10/1916 - 11/10/1916 - 5/21/1998 - 7/11/1979 - 3/20/2013 - 10/5/1999 - 8/14/1978 - 10/22/1996 - 8/13/2013 - 9/18/2001 - 9/18/2001 - 10/22/1979 - 6/19/2008 - |
| 20-15-104-008-0000 20-23-413-0114-0000 20-23-413-0114-0000 20-23-226-021-0000 20-26-102-039-0000 20-26-102-039-0000 20-23-214-003-0000 20-23-217-003-0000 20-23-217-003-0000 20-26-401-019-0000 20-26-401-019-0000 20-26-417-005-0000 20-23-220-017-0000 20-23-220-017-0000 20-23-227-034-0000 20-23-225-006-0000 20-23-225-006-0000 20-23-412-009-0000 20-23-412-009-0000 20-23-412-009-0000 20-23-220-010-0000 20-23-220-010-0000 20-23-220-010-0000 20-23-220-010-0000 20-23-220-010-0000 20-23-220-010-0000 20-23-220-010-0000 20-23-220-010-0000 20-23-220-010-0000 20-23-220-010-0000 20-23-220-010-0000 20-23-220-010-0000 20-23-220-010-0000 20-23-220-010-0000 20-23-220-010-0000 20-23-220-010-0000 20-23-220-010-0000 20-23-220-010-0000 20-23-220-010-0000 20-23-220-010-0000 20-24-12-019-0000 20-25-208-23-0000 20-26-421-006-0000 20-26-421-006-0000 20-26-421-006-0000 20-26-421-006-0000 20-26-421-001-0000 20-26-421-001-0000 20-26-421-001-0000 20-26-421-001-0000 20-26-421-001-0000 20-26-421-001-0000 20-26-421-001-0000 20-26-421-001-0000 20-26-421-001-0000 20-23-204-001-0000 20-23-204-001-0000 20-23-204-001-0000 20-23-204-001-0000 20-23-204-001-0000 20-23-204-001-0000 20-23-204-001-0000 20-23-204-001-0000 20-23-204-001-0000 20-23-204-001-0000 20-23-204-001-0000 20-23-204-001-0000 20-23-204-001-0000 20-23-204-001-0000 20-23-204-001-0000 20-23-204-001-0000 20-23-204-001-0000 20-23-204-001-0000 20-23-204-001-0000 20-23-204-001-0000 20-23-204-001-0000 20-23-204-001-0000 20-23-204-001-0000 20-23-204-001-0000 20-23-204-001-0000 20-23-204-001-0000 20-23-204-001-0000 20-23-204-001-0000 20-23-204-001-0000 20-23-204-001-0000 20-23-204-001-0000 20-23-204-001-0000 20-23-204-001-0000 20-23-204-001-0000 20-23-204-001-0000 20-23-204-001-0000 20-23-204-001-0000 20-23-204-001-0000 20-23-204-001-0000 20-23-204-001-0000 20-23-204-001-0000 20-23-204-001-0000 20-23-204-001-0000 20-23-204-001-0000 20-23-204-001-0000 20-23-204-001-0000 | 5500 S UNIVERSITY AVE 1429 E 69TH ST 1525 E 66TH PL 1420 E MARQUETTE RD 7152 S ELLIS AVE 1449 E 69TH ST 1408 E 66TH PL 1410 E 69TH ST 1408 E 66TH PL 1410 E 75TH ST 1439 E 77TH ST 1439 E 66TH PL 1700 S BLACKSTONE AVE 2212 E 71ST ST 1439 E 67TH PL 1700 S BLACKSTONE AVE 2212 E 71ST ST 1439 E 73RD ST 6939 S DORCHESTER AVE 1936 S DORCHESTER AVE 1450 E MARQUETTE RD 1450 S WOODLAWN AVE 1450 E MARQUETTE RD 1403 E 66TH PL 6736 S DORCHESTER AVE 1404 E MARQUETTE RD 1403 E 66TH PL 6736 S DORCHESTER AVE 1404 E MARQUETTE RD 1403 E 66TH PL 6736 S DORCHESTER AVE 1404 E MARQUETTE RD 1403 E 66TH PL 6736 S DORCHESTER AVE 1408 E 71ST ST 2200 E 71ST | Owned by City | PD 43 RT-4 RM-5 RM-5 RS-3 RT-4 RM-5 RS-3 RT-4 RM-5 RS-3 RT-4 RM-5 RT-4 RM-5 RS-3 RM-5 RT-4 RT-4 RT-4 RT-4 RT-5 RT-4 RT-4 RT-4 RT-5 RT-4 RT-4 RT-7 RT-4 RT-8 RT-8 RT-9 RT-1 RT-1 RT-1 RT-1 RT-1 RT-1 RT-1 RT-1 | 5 HYDE PARK 5 SOUTH SHORE 5 WOODLAWN 5 WOODLAWN 5 GREATER GRAND CROSSING 5 GREATER GRAND CROSSING 5 SOUTH SHORE 5 WOODLAWN 5 SOUTH SHORE 5 WOODLAWN 6 WOODLAWN 7 SOUTH SHORE 7 SOUTH SHORE 8 SOUTH SHORE 9 SOUTH SHORE 10 SOUTH SHORE | Verified Verified Verified Partially Verified Unverified Verified Unverified Verified Verified Verified Verified Verified Verified Unverified Unverified Unverified Verified Verified Verified Verified Verified Verified Verified Verified | | 9/25/1996 - 4/17/1985 - 6/6/1972 |
| 20-15-104-008-0000 20-23-413-0114-0000 20-23-126-021-0000 20-23-226-021-0000 20-23-220-018-0000 20-26-102-039-0000 20-23-214-003-0000 20-23-414-003-0000 20-23-217-003-0000 20-26-401-019-0000 20-23-2100-0000 20-23-117-016-0000 20-23-117-016-0000 20-23-117-016-0000 20-23-117-016-0000 20-23-117-016-0000 20-23-117-016-0000 20-23-117-016-0000 20-23-117-016-0000 20-23-117-016-0000 20-23-117-016-0000 20-23-117-016-0000 20-23-117-016-0000 20-23-116-010000 20-23-116-010000 20-23-116-013-0000 20-23-116-013-0000 20-23-116-013-0000 20-23-122-006-0000 20-23-122-006-0000 20-23-122-006-0000 20-23-122-006-0000 20-23-122-006-0000 20-23-122-006-0000 20-23-122-006-0000 20-23-122-006-0000 20-23-121-010-0000 20-23-121-010-0000 20-23-121-010-0000 20-23-121-010-0000 20-23-121-010-0000 20-23-121-010-0000 20-23-121-010-0000 20-23-121-010-0000 20-23-121-010-0000 20-23-121-010-0000 20-23-121-010-0000 20-23-121-010-0000 20-23-121-010-0000 20-23-121-010-0000 20-23-121-010-0000 20-23-121-010-0000 20-23-120-010-0000 20-23-120-010-0000 20-23-120-010-0000 20-23-120-010-0000 20-23-120-010-0000 20-23-120-010-0000 20-23-120-010-0000 20-23-120-010-0000 20-23-120-010-0000 20-23-120-010-0000 20-23-120-010-0000 20-23-120-010-0000 20-23-120-010-0000 20-23-120-010-0000 20-23-120-010-0000 20-23-120-010-0000 20-23-120-010-0000 20-23-120-010-0000 20-23-120-010-0000 20-23-120-010-0000 20-23-120-010-0000 20-23-120-010-0000 20-23-120-010-0000 20-23-120-010-0000 20-23-120-010-0000 20-23-120-010-0000 20-23-120-010-0000 20-23-120-010-0000 20-23-120-010-0000 20-23-120-010-0000 20-23-120-010-0000 20-23-120-010-0000 20-23-120-010-0000 20-23-120-010-0000 20-23-120-010-0000 20-23-120-010-0000 20-23-120-010-0000 20-23-120-010-0000 20-23-120-010-0000 20-23-120-010-0000 20-23-120-010-0000 20-23-120-010-0000 20-23-120-010-0000 20-23-120-010-0000 20-23-120-010-0000 20-23-120-010-0000 20-23-120-010-0000 20-23-120-010-0000 20-23-120-010-0000 20-23-120-010-0000 20-23-120-010-0000 20-23-120-010-0000 20-23-120-010-0000 20-23-120-010-0000 20-23-120-010-0000 20-23-120-010-0000 | 5500 S UNIVERSITY AVE 1429 E 69TH ST 1525 E 66TH PL 1420 E MARQUETTE RD 7152 S ELLIS AVE 1449 E 69TH ST 1449 E 69TH ST 1449 E 69TH ST 1449 E 69TH ST 1430 E 75TH ST 1353 E 75TH ST 1353 E 75TH ST 1414 E MARQUETTE RD 6541 S GREENWOOD AVE 1419 E 66TH PL 7700 S BLACKSTONE AVE 2212 E 71ST ST 1916 E 73RD ST 6939 S DORCHESTER AVE 6933 S DORCHESTER AVE 7105 S WOODLAWN AVE 1450 E MARQUETTE RD 1401 E MARQUETTE RD 1402 E MARQUETTE RD 1403 E 87EN ST 6738 S DORCHESTER AVE 7105 S WOODLAWN AVE 1402 E MARQUETTE RD 1403 E 66TH PL 6736 S DORCHESTER AVE 1708 F S BRESKEL AVE 1404 E MARQUETTE RD 1401 E MARQUETTE RD 1402 E MARQUETTE RD 1403 E 67TH PL 6736 S DORCHESTER AVE 1708 S BLACKSTONE AVE 1521 E MARQUETTE RD 1431 E 7TTH ST 16935 S DORCHESTER AVE 1411 E BLACKSTONE AVE 1521 E MARQUETTE RD 1432 E 7TTH ST 1701 S SUATCH STAVE 1433 E 7TTH ST 1701 S SUATCH STAVE 1433 E 7TTH ST 1701 S SUHCHESTON AVE 1433 E 7TTH ST 1701 S SUHCH CHICAGO AVE 1408 S SIONY ISLAND AVE 16828 S STONY ISLAND AVE 16828 S STONY ISLAND AVE 16828 S STONY ISLAND AVE 1693 S DORCHESTER AVE 16828 S STONY ISLAND AVE 1693 S DORCHESTER AVE 16828 S STONY ISLAND AVE 16935 S DORCHESTER AVE 16828 S STONY ISLAND AVE 16935 S DORCHESTER AVE 16935 S DORCHESTER AVE 16828 S STONY ISLAND AVE 16935 S DORCHESTER AVE 16935 S DORCHESTER AVE 1745 S GREENWOOD AVE | Owned by City | PD 43 RT-4 RM-5 RM-5 RS-3 RT-4 RM-5 PD 984 B3-2 RS-3 RM-5 RT-4 RM-5 RS-3 B1-3 RM-5 RT-4 RT-4 RS-3 RM-5 RT-4 RT-4 RS-3 RM-5 RT-4 RT-4 RT-4 RS-3 RM-5 RT-4 RT-4 RT-5 RM-5 RM-5 RM-5 RM-5 RM-5 RM-5 RM-5 RM | 5 HYDE PARK 5 SOUTH SHORE 5 WOODLAWN 5 WOODLAWN 5 GREATER GRAND CROSSING 5 SOUTH SHORE 5 WOODLAWN 5 SOUTH SHORE 5 WOODLAWN 5 SOUTH SHORE 5 SOUTH SHORE 5 WOODLAWN 5 WOODLAWN 5 WOODLAWN 5 SOUTH SHORE 5 WOODLAWN 6 WOODLAWN 6 WOODLAWN 7 WOODLAWN 7 WOODLAWN 8 WOODLAWN 8 WOODLAWN 9 WOODLAWN 9 WOODLAWN 10 WOODLAWN 10 WOODLAWN 10 WOODLAWN 10 WOODLAWN 10 WOODLAWN 10 SOUTH SHORE 10 | Verified Verified Verified Verified Unverified Verified Verified Verified Verified Unverified Unverified Unverified Unverified Unverified Verified Verified Unverified | | 9/25/1996 - 4/17/1985 - 6/6/1972 - 10/5/1993 - 7/11/1979 - 3/20/2013 - 10/5/1999 - 8/14/1978 - 10/22/1996 - 8/13/2013 - 9/18/2001 - 9/18/2001 - 9/18/2001 - 10/22/1979 - 6/19/2008 - |
| 20-15-104-008-0000 20-23-413-0114-0000 20-23-1226-021-0000 20-23-220-018-0000 20-26-102-039-0000 20-26-102-039-0000 20-23-214-003-0000 20-23-217-03-0000 20-23-217-03-0000 20-26-401-019-0000 20-26-401-019-0000 20-23-210-017-0000 20-23-217-016-0000 20-23-217-016-0000 20-23-217-016-0000 20-23-217-016-0000 20-23-117-016-0000 20-23-117-016-0000 20-23-117-016-0000 20-23-117-016-0000 20-23-117-016-0000 20-23-117-016-0000 20-23-121-0000 20-23-121-00000 20-23-121-0000 20-23-121-0000 20-23-121-0000 20-23-121-0000 20-23-121-0000 20-23-121-0000 20-23-121-0000 20-23-121-0000 20-23-121-0000 20-23-121-0000 20-23-121-0000 20-23-121-0000 20-23-121-0000 20-23-121-0000 20-23-121-0000 20-23-121-0000 20-23-121-0000 20-23-121-0000 20-23-121-0000 20-23-121-0000 20-23-121-0000 20-23-121-0000 20-23-121-0000 20-23-121-0000 20-23-121-0000 20-23-121-0000 20-23-121-0000 20-23-121-0000 20-23-121-0000 20-23-121-0000 20-23-121-0000 20-23-121-0000 20-23-121-0000 20-23-121-00000 20-23-121-0000 20-23-121-00000 20-23-121-00000 20-23-121-00000 20-23-121-00000 20-23-121-00000 20-23-121-00000 20-23-121-000000 20-23-121-00000 20-23-121-00000 20-23-121-00000 20-23-121-000000 20-23-121-00000 20-23-121-00000 20-23-121-00000 20-23-121-00000 20-23-121-000000 20-23-121-000000 20-23-121-000000 20-23-121-000000 20-23-121-000000 20-23-121-000000 20-23-121-000000 20-23-121-000000 20-23-121-000000 20-23-121-000000 20-23-121-0000000 20-23-121-00000000 20-23-121-000000000000000000000000000000 | 5500 S UNIVERSITY AVE 1429 E 69TH ST 1525 E 66TH PL 1420 E MARQUETTE RD 7152 S ELLIS AVE 1449 E 69TH ST 1408 E 66TH PL 1410 E 69TH ST 1408 E 66TH PL 1410 E 69TH ST 1408 E 66TH PL 1310 E 75TH ST 1431 E 77TH ST 1414 E MARQUETTE RD 6541 S GREENWOOD AVE 1439 E 77TH ST 1414 E MARQUETTE RD 1916 E 73RD ST 6939 S DORCHESTER AVE 1933 S DORCHESTER AVE 1450 E MARQUETTE RD 1916 E 73RD ST 6939 S DORCHESTER AVE 1450 E MARQUETTE RD 1405 E MARQUETTE RD 1405 E MARQUETTE RD 1405 E MARQUETTE RD 1406 E MARQUETTE RD 1407 E MARQUETTE RD 1408 E 50REVEL AVE 1440 E MARQUETTE RD 1408 E 66TH PL 6736 S DORCHESTER AVE 1408 E MARQUETTE RD 1408 E 66TH PL 6736 S DORCHESTER AVE 1408 E 71ST ST 12000 E 71ST ST 12001 E 71ST ST 12003 S DORCHESTER AVE 1441 E 77TH ST 16935 S DORCHESTER AVE 1451 S BLACKSTONE AVE 1521 E MARQUETTE RD 1778 S BLACKSTONE AVE 1433 E 77TH ST 16935 S DORCHESTER AVE 1433 E 77TH ST 15015 S KIMBARK AVE 1671 S SOUTH CHICAGO AVE 1649 S BLACKSTONE AVE 1648 S S GREENWOOD AVE 1648 S S STONY ISLAND AVE 16828 S STONY ISLAND AVE 16828 S STONY ISLAND AVE 1643 S PASTON AVE 1443 E 77TH ST | Owned by City | PD 43 RT-4 RM-5 RM-5 RS-3 RT-4 RM-5 PD 984 B3-2 RS-3 RM-5 RT-4 RM-5 RS-3 B1-3 RM-5 RT-4 RT-4 RT-4 RS-3 RM-5 RT-4 RT-4 RT-4 RS-3 RM-5 RT-4 RT-4 RT-4 RS-3 RM-5 RM-5 RM-5 RM-5 RM-5 RM-5 RM-5 RM-5 | 5 HYDE PARK 5 SOUTH SHORE 5 WOODLAWN 5 WOODLAWN 5 GREATER GRAND CROSSING 5 GREATER GRAND CROSSING 5 SOUTH SHORE 5 WOODLAWN 5 SOUTH SHORE 5 SOUTH SHORE 5 WOODLAWN 5 WOODLAWN 5 WOODLAWN 5 SOUTH SHORE 6 SOUTH SHORE 7 WOODLAWN 7 WOODLAWN 8 WOODLAWN 8 WOODLAWN 9 WOODLAWN 9 WOODLAWN 10 WOO | Verified Verified Verified Verified Unverified Verified Verified Verified Verified Verified Unverified Unverified Unverified Unverified Unverified Unverified Unverified Verified Verified Verified Unverified Unverified Unverified Unverified Unverified Unverified Unverified Unverified Unverified Verified Verified Verified | | 9/25/1996 - 4/17/1985 - 6/6/1972 - 11/10/1916 - 11/10/1916 - 5/21/1998 - 7/11/1979 - 3/20/2013 - 10/5/1999 - 8/14/1978 - 10/22/1996 - 8/13/2013 - 9/18/2001 - 9/18/2001 - 10/22/1979 - 6/19/2008 - |
| 20-15-104-008-0000 20-23-413-0114-0000 20-23-126-021-0000 20-23-226-021-0000 20-23-220-018-0000 20-26-102-039-0000 20-23-214-003-0000 20-23-414-003-0000 20-23-217-003-0000 20-26-401-019-0000 20-23-2100-0000 20-23-117-016-0000 20-23-117-016-0000 20-23-117-016-0000 20-23-117-016-0000 20-23-117-016-0000 20-23-117-016-0000 20-23-117-016-0000 20-23-117-016-0000 20-23-117-016-0000 20-23-117-016-0000 20-23-117-016-0000 20-23-117-016-0000 20-23-116-010000 20-23-116-010000 20-23-116-013-0000 20-23-116-013-0000 20-23-116-013-0000 20-23-122-006-0000 20-23-122-006-0000 20-23-122-006-0000 20-23-122-006-0000 20-23-122-006-0000 20-23-122-006-0000 20-23-122-006-0000 20-23-122-006-0000 20-23-121-010-0000 20-23-121-010-0000 20-23-121-010-0000 20-23-121-010-0000 20-23-121-010-0000 20-23-121-010-0000 20-23-121-010-0000 20-23-121-010-0000 20-23-121-010-0000 20-23-121-010-0000 20-23-121-010-0000 20-23-121-010-0000 20-23-121-010-0000 20-23-121-010-0000 20-23-121-010-0000 20-23-121-010-0000 20-23-120-010-0000 20-23-120-010-0000 20-23-120-010-0000 20-23-120-010-0000 20-23-120-010-0000 20-23-120-010-0000 20-23-120-010-0000 20-23-120-010-0000 20-23-120-010-0000 20-23-120-010-0000 20-23-120-010-0000 20-23-120-010-0000 20-23-120-010-0000 20-23-120-010-0000 20-23-120-010-0000 20-23-120-010-0000 20-23-120-010-0000 20-23-120-010-0000 20-23-120-010-0000 20-23-120-010-0000 20-23-120-010-0000 20-23-120-010-0000 20-23-120-010-0000 20-23-120-010-0000 20-23-120-010-0000 20-23-120-010-0000 20-23-120-010-0000 20-23-120-010-0000 20-23-120-010-0000 20-23-120-010-0000 20-23-120-010-0000 20-23-120-010-0000 20-23-120-010-0000 20-23-120-010-0000 20-23-120-010-0000 20-23-120-010-0000 20-23-120-010-0000 20-23-120-010-0000 20-23-120-010-0000 20-23-120-010-0000 20-23-120-010-0000 20-23-120-010-0000 20-23-120-010-0000 20-23-120-010-0000 20-23-120-010-0000 20-23-120-010-0000 20-23-120-010-0000 20-23-120-010-0000 20-23-120-010-0000 20-23-120-010-0000 20-23-120-010-0000 20-23-120-010-0000 20-23-120-010-0000 20-23-120-010-0000 20-23-120-010-0000 20-23-120-010-0000 | 5500 S UNIVERSITY AVE 1429 E 69TH ST 1525 E 66TH PL 1420 E MARQUETTE RD 7152 S ELLIS AVE 1449 E 69TH ST 1449 E 69TH ST 1449 E 69TH ST 1449 E 69TH ST 1430 E 75TH ST 1353 E 75TH ST 1353 E 75TH ST 1414 E MARQUETTE RD 6541 S GREENWOOD AVE 1419 E 66TH PL 7700 S BLACKSTONE AVE 2212 E 71ST ST 1916 E 73RD ST 6939 S DORCHESTER AVE 6933 S DORCHESTER AVE 7105 S WOODLAWN AVE 1450 E MARQUETTE RD 1401 E MARQUETTE RD 1402 E MARQUETTE RD 1403 E 87EN ST 6738 S DORCHESTER AVE 7105 S WOODLAWN AVE 1402 E MARQUETTE RD 1403 E 66TH PL 6736 S DORCHESTER AVE 1708 F S BRESKEL AVE 1404 E MARQUETTE RD 1401 E MARQUETTE RD 1402 E MARQUETTE RD 1403 E 67TH PL 6736 S DORCHESTER AVE 1708 S BLACKSTONE AVE 1521 E MARQUETTE RD 1431 E 7TTH ST 16935 S DORCHESTER AVE 1411 E BLACKSTONE AVE 1521 E MARQUETTE RD 1432 E 7TTH ST 1701 S SUATCH STAVE 1433 E 7TTH ST 1701 S SUATCH STAVE 1433 E 7TTH ST 1701 S SUHCHESTON AVE 1433 E 7TTH ST 1701 S SUHCH CHICAGO AVE 1408 S SIONY ISLAND AVE 16828 S STONY ISLAND AVE 16828 S STONY ISLAND AVE 16828 S STONY ISLAND AVE 1693 S DORCHESTER AVE 16828 S STONY ISLAND AVE 1693 S DORCHESTER AVE 16828 S STONY ISLAND AVE 16935 S DORCHESTER AVE 16828 S STONY ISLAND AVE 16935 S DORCHESTER AVE 16935 S DORCHESTER AVE 16828 S STONY ISLAND AVE 16935 S DORCHESTER AVE 16935 S DORCHESTER AVE 1745 S GREENWOOD AVE | Owned by City | PD 43 RT-4 RM-5 RM-5 RS-3 RT-4 RM-5 PD 984 B3-2 RS-3 RM-5 RT-4 RM-5 RS-3 B1-3 RM-5 RT-4 RT-4 RS-3 RM-5 RT-4 RT-4 RS-3 RM-5 RT-4 RT-4 RT-4 RS-3 RM-5 RT-4 RT-4 RT-5 RM-5 RM-5 RM-5 RM-5 RM-5 RM-5 RM-5 RM | 5 HYDE PARK 5 SOUTH SHORE 5 WOODLAWN 5 WOODLAWN 5 GREATER GRAND CROSSING 5 SOUTH SHORE 5 WOODLAWN 5 SOUTH SHORE 5 WOODLAWN 5 SOUTH SHORE 5 SOUTH SHORE 5 WOODLAWN 5 WOODLAWN 5 WOODLAWN 5 SOUTH SHORE 5 WOODLAWN 6 WOODLAWN 6 WOODLAWN 7 WOODLAWN 7 WOODLAWN 8 WOODLAWN 8 WOODLAWN 9 WOODLAWN 9 WOODLAWN 10 WOODLAWN 10 WOODLAWN 10 WOODLAWN 10 WOODLAWN 10 WOODLAWN 10 SOUTH SHORE 10 | Verified Verified Verified Verified Unverified Verified Verified Verified Verified Unverified Unverified Unverified Unverified Unverified Verified Verified Unverified | | 9/25/1996 - 4/17/1985 - 6/6/1972 - 11/10/1916 - 11/10/1916 - 5/21/1998 - 7/11/1979 - 3/20/2013 - 10/5/1999 - 8/14/1978 - 10/22/1996 - 8/13/2013 - 9/18/2001 - 9/18/2001 - 10/22/1979 - 6/19/2008 - |

| 20.25.200.040.0000 | 4220 F 72ND CT | Ownered how City | | DC 2 | E CREATER CRAND CROSSING | Unverified | |
|------------------------------------------|-----------------------------------------------|--------------------------------|---|--------------|------------------------------------------------------|------------------------------------------|--------------|
| 20-26-208-010-0000 20-26-216-001-0000 | 1229 E 72ND ST 7343 S WOODLAWN AVE | Owned by City Owned by City | - | RS-3 M1-2 | 5 GREATER GRAND CROSSING 5 GREATER GRAND CROSSING | Unverified | - |
| 20-23-415-001-0000 | 1501 E 69TH ST | Owned by City | - | RT-4 | 5 SOUTH SHORE | Unverified | |
| 20-23-225-018-0000 | 1448 E 66TH PL | Owned by City | - | RM-5 | 5 WOODLAWN | Unverified | - |
| 20-23-217-018-0000 | 6402 S STONY ISLAND AVE | Owned by City | - | B3-5 | 5 WOODLAWN | Verified | 7/29/1999 - |
| 20-26-104-024-0000 | 7106 S GREENWOOD AVE | Owned by City | - | RS-3 | 5 GREATER GRAND CROSSING | Unverified | |
| 20-26-104-022-0000 | 7157 S DOBSON AVE | Owned by City | - | RS-3 | 5 GREATER GRAND CROSSING | Unverified | - |
| 20-11-329-017-0000 | 5459 S ELLIS AVE | Owned by City | - | RT-4 | 5 HYDE PARK | Unverified | - |
| 20-23-411-018-0000 | 6943 S KIMBARK AVE | Owned by City | - | RS-3 | 5 GREATER GRAND CROSSING | Partially Verified | - |
| 20-23-219-011-0000 | 1549 E 65TH ST | Owned by City | - | B3-5 | 5 WOODLAWN | Partially Verified | - |
| 20-26-414-009-0000 | 7617 S DANTE AVE | Owned by City | - | RS-3 | 5 SOUTH SHORE | Unverified | - |
| 20-23-226-014-0000 | 1512 E 66TH PL | Owned by City | - | RM-5 | 5 WOODLAWN | Partially Verified | - |
| 20-26-412-008-0000 | 7647 S SOUTH CHICAGO AVE | Owned by City | - | C1-2 | 5 SOUTH SHORE | Unverified | - |
| 20-23-226-016-0000 20-23-412-025-0000 | 1516 E 66TH PL 6953 S DORCHESTER AVE | Owned by City Owned by City | - | RM-5 RT-4 | 5 WOODLAWN 5 SOUTH SHORE | Partially Verified Partially Verified | - |
| 20-24-325-039-0000 | 7047 S EAST END AVE | Owned by City | | B3-2 | 5 SOUTH SHORE | Partially Verified | |
| 20-24-323-039-0000 | 7119 S UNIVERSITY AVE | Owned by City | | RS-3 | 5 GREATER GRAND CROSSING | Unverified | |
| 20-23-420-004-0000 | 7008 S KIMBARK AVE | Owned by City | _ | RS-3 | 5 GREATER GRAND CROSSING | Partially Verified | _ |
| 20-26-423-013-0000 | 7760 S STONY ISLAND AVE | Owned by City | _ | C2-2 | 5 SOUTH SHORE | Partially Verified | _ |
| 20-23-225-007-0000 | 1426 E MARQUETTE RD | Owned by City | - | RM-5 | 5 WOODLAWN | Partially Verified | _ |
| 20-23-411-021-0000 | 6949 S KIMBARK AVE | Owned by City | - | RS-3 | 5 GREATER GRAND CROSSING | Partially Verified | _ |
| 20-26-413-029-0000 | 7656 S DANTE AVE | Owned by City | - | RS-3 | 5 SOUTH SHORE | Unverified | |
| 20-26-216-002-0000 | 7329 S WOODLAWN AVE | Owned by City | - | M1-2 | 5 GREATER GRAND CROSSING | Unverified | - |
| 20-23-412-027-0000 | 6746 S DORCHESTER AVE | Owned by City | - | RT-4 | 5 SOUTH SHORE | Partially Verified | - |
| 20-23-121-022-0000 | 6602 S DREXEL AVE | Owned by City | - | RT-4 | 5 WOODLAWN | Partially Verified | - |
| 20-26-122-025-0000 | 7306 S WOODLAWN AVE | Owned by City | - | RS-3 | 5 GREATER GRAND CROSSING | Unverified | - |
| 20-23-412-028-0000 | 6748 S DORCHESTER AVE | Owned by City | - | RT-4 | 5 SOUTH SHORE | Partially Verified | - |
| 20-26-122-034-0000 | 7332 S WOODLAWN AVE | Owned by City | - | RS-3 | 5 GREATER GRAND CROSSING | Partially Verified | - |
| 20-26-414-031-0000 | 7630 S BLACKSTONE AVE | Owned by City | - | RS-3 | 5 SOUTH SHORE | Unverified | - |
| 20-23-225-011-0000 | 1422 E 66TH PL 1509 E 67TH PL | Owned by City | - | RM-5 | 5 WOODLAWN | Unverified | - |
| 20-23-405-002-0000 20-26-208-002-0000 | 1205 E 72ND ST | Owned by City Owned by City | - | RM-5 RS-3 | 5 SOUTH SHORE 5 GREATER GRAND CROSSING | Partially Verified Unverified | - |
| 20-26-412-007-0000 | 7643 S SOUTH CHICAGO AVE | Owned by City | - | C1-2 | 5 SOUTH SHORE | Unverified | - |
| 20-26-414-027-0000 | 7616 S BLACKSTONE AVE | Owned by City | - | RS-3 | 5 SOUTH SHORE | Unverified | |
| 20-26-122-027-0000 | 7310 S WOODLAWN AVE | Owned by City | _ | RS-3 | 5 GREATER GRAND CROSSING | Unverified | |
| 20-26-413-027-0000 | 7650 S DANTE AVE | Owned by City | _ | RS-3 | 5 SOUTH SHORE | Partially Verified | _ |
| 20-26-414-025-0000 | 1442 E 77TH ST | Owned by City | - | RS-3 | 5 SOUTH SHORE | Partially Verified | _ |
| 20-23-411-017-0000 | 6941 S KIMBARK AVE | Owned by City | - | RS-3 | 5 GREATER GRAND CROSSING | Partially Verified | _ |
| 20-26-101-029-0000 | 7138 S INGLESIDE AVE | Owned by City | - | RS-3 | 5 GREATER GRAND CROSSING | Unverified | - |
| 20-23-409-042-0000 | 7052 S WOODLAWN AVE | Owned by City | - | RS-3 | 5 GREATER GRAND CROSSING | Unverified | |
| 20-25-109-005-0000 | 7121 S EUCLID AVE | Owned by City | - | RT-4 | 5 SOUTH SHORE | Partially Verified | |
| 20-26-200-009-0000 | 1223 E 71ST ST | Owned by City | - | RS-3 | 5 GREATER GRAND CROSSING | Unverified | - |
| 20-23-226-018-0000 | 1518 E 66TH PL | Owned by City | - | RM-5 | 5 WOODLAWN | Partially Verified | - |
| 20-25-122-008-0000 | 1953 E 72ND PL | Owned by City | - | RT-4 | 5 SOUTH SHORE | Partially Verified | - |
| 20-23-419-031-0000 | 7044 S KIMBARK AVE | Owned by City | - | RS-3 | 5 GREATER GRAND CROSSING | Partially Verified | - |
| 20-23-412-029-0000 | 6748 S DORCHESTER AVE | Owned by City | - | RT-4 | 5 SOUTH SHORE | Partially Verified | - |
| 20-23-226-015-0000 | 1514 E 66TH PL | Owned by City | - | RM-5 | 5 WOODLAWN | Partially Verified | - |
| 20-23-423-025-0000 | 7020 S HARPER AVE | Owned by City | - | RT-4 | 5 SOUTH SHORE | Unverified | - |
| 20-21-130-016-0000 | 426 W MARQUETTE RD | Owned by City | - | RT-4 RS-3 | 6 ENGLEWOOD | Unverified | - |
| 20-20-231-014-0000 20-20-231-013-0000 | 6639 S GREEN ST 6637 S GREEN ST | Owned by City Owned by City | - | RS-3 | 6 ENGLEWOOD 6 ENGLEWOOD | Unverified Unverified | - |
| 20-21-128-003-0000 | 6639 S PARNELL AVE | Owned by City | | RT-4 | 6 ENGLEWOOD | Unverified | |
| 20-21-128-003-0000 | 6625 S UNION AVE | Owned by City | - | RT-4 | 6 ENGLEWOOD | Unverified | |
| 20-21-125-015-0000 | 6602 S LOWE AVE | Owned by City | _ | RT-4 | 6 ENGLEWOOD | Unverified | |
| 20-20-221-018-0000 | 6543 S SANGAMON ST | Owned by City | _ | RS-3 | 6 ENGLEWOOD | Unverified | _ |
| 20-20-220-004-0000 | 6509 S MORGAN ST | Owned by City | - | RS-3 | 6 ENGLEWOOD | Unverified | _ |
| 20-21-420-028-0000 | 318 W 71ST ST | Owned by City | - | RT-4 | 6 GREATER GRAND CROSSING | Verified | 5/14/2002 - |
| 20-20-413-023-0000 | 914 W 69TH ST | Owned by City | - | RS-3 | 6 ENGLEWOOD | Unverified | |
| 20-21-126-035-0000 | 6652 S PARNELL AVE | Owned by City | - | RT-4 | 6 ENGLEWOOD | Partially Verified | |
| 20-21-127-036-0000 | 6640 S NORMAL BLVD | Owned by City | - | RT-4 | 6 ENGLEWOOD | Partially Verified | |
| 20-21-125-014-0000 | 6600 S LOWE AVE | Owned by City | - | RT-4 | 6 ENGLEWOOD | Partially Verified | - |
| 20-28-106-001-0000 | 7101 S NORMAL BLVD | Owned by City | - | RT-4 | 6 ENGLEWOOD | Verified | 2/22/1996 - |
| 20-22-306-041-0000 | 30 E 69TH ST | Owned by City | - | RS-3 | 6 GREATER GRAND CROSSING | Verified | 5/14/1976 - |
| 20-29-207-005-0000 | 821 W 71ST ST | Owned by City | - | B1-2 | 6 ENGLEWOOD | Unverified | - |
| 20-28-218-005-0000 | 7317 S PRINCETON AVE | Owned by City | - | RT-4 | 6 GREATER GRAND CROSSING | Unverified | - |
| 20-28-218-028-0000 | 7354 S YALE AVE | Owned by City | - | RT-4 | 6 GREATER GRAND CROSSING | Unverified | - |
| 20-27-214-002-0000 | 7203 S LANGLEY AVE | Owned by City | - | RS-3 | 6 GREATER GRAND CROSSING | Unverified | - |
| 20-28-208-022-0000 20-28-209-009-0000 | 7226 S HARVARD AVE 7233 S HARVARD AVE | Owned by City Owned by City | - | RT-4 RM-5 | 6 GREATER GRAND CROSSING 6 GREATER GRAND CROSSING | Unverified Unverified | - |
| 20-28-209-025-0000 | 7250 S PRINCETON AVE | Owned by City | | RT-4 | 6 GREATER GRAND CROSSING | Unverified | |
| 20-28-211-020-0000 | 7224 S WENTWORTH AVE | Owned by City | | C1-2 | 6 GREATER GRAND CROSSING | Unverified | |
| 20-21-324-027-0000 | 7020 S WALLACE ST | Owned by City | _ | RS-3 | 6 ENGLEWOOD | Unverified | - |
| 20-20-320-034-0000 | 6934 S ADA ST | Owned by City | - | RS-3 | 6 WEST ENGLEWOOD | Unverified | - |
| 20-20-321-034-0000 | 6928 S THROOP ST | Owned by City | - | RS-3 | 6 WEST ENGLEWOOD | Unverified | |
| 20-21-308-019-0000 | 6814 S LOWE AVE | Owned by City | - | RT-4 | 6 ENGLEWOOD | Unverified | |
| 20-20-329-018-0000 | 1324 W 71ST ST | Owned by City | - | RS-3 | 6 WEST ENGLEWOOD | Unverified | - |
| 20-21-400-002-0000 | 6705 S STEWART AVE | Owned by City | - | RT-4 | 6 ENGLEWOOD | Unverified | - |
| 20-21-301-016-0000 | 6755 S EMERALD AVE | Owned by City | - | RT-4 | 6 ENGLEWOOD | Unverified | - |
| 20-20-406-025-0000 | 6708 S GREEN ST | Owned by City | - | RS-3 | 6 ENGLEWOOD | Unverified | - |
| 20-20-406-043-0000 | 6725 S PEORIA ST | Owned by City | - | RS-3 | 6 ENGLEWOOD | Unverified | - |
| 20-20-411-020-0000 | 6851 S CARPENTER ST | Owned by City | - | RS-3 | 6 ENGLEWOOD | Unverified | - |
| 20-21-304-011-0000 | 6745 S PARNELL AVE | Owned by City | - | RT-4 | 6 ENGLEWOOD | Unverified | - |
| 20-21-420-032-0000 | 7036 S PRINCETON AVE | Owned by City | - | RT-4 | 6 GREATER GRAND CROSSING | Unverified | - |
| 20-20-414-002-0000 | 6805 S PEORIA ST | Owned by City | - | RS-3 | 6 ENGLEWOOD | Unverified | - |
| 20-22-414-022-0000 20-27-215-034-0000 | 6910 S VERNON AVE 7246 S COTTAGE GROVE AVE | Owned by City Owned by City | - | B3-1 C1-2 | 6 GREATER GRAND CROSSING 6 GREATER GRAND CROSSING | Unverified Unverified | - |
| 20-27-215-034-0000 | 7014 S VINCENNES AVE | Owned by City | - | B1-1 | 6 GREATER GRAND CROSSING | Unverified | - - |
| 20-27-404-001-0000 | 601 E 75TH ST | Owned by City | _ | B1-1 | 6 GREATER GRAND CROSSING | Unverified | - |
| 20-20-419-008-0000 | 1009 W 69TH ST | Owned by City | - | RS-3 | 6 ENGLEWOOD | Unverified | - |
| 20-20-423-019-0000 | 6914 S HALSTED ST | Owned by City | - | C1-2 | 6 ENGLEWOOD | Unverified | - |
| 20-28-100-011-0000 | 7135 S HALSTED ST | Owned by City | - | B1-2 | 6 ENGLEWOOD | Unverified | - |
| 20-28-102-033-0000 | 7150 S LOWE AVE | Owned by City | - | RT-4 | 6 ENGLEWOOD | Verified | 3/4/2004 - |
| 20-28-107-032-0000 | 7140 S STEWART AVE | Owned by City | - | RT-4 | 6 ENGLEWOOD | Unverified | - |
| 20-28-107-034-0000 | 400 W 72ND ST | Owned by City | - | B3-2 | 6 ENGLEWOOD | Unverified | - |
| 20-27-203-025-0000 | 7114 S ST LAWRENCE AVE | Owned by City | - | RS-3 | 6 GREATER GRAND CROSSING | Verified | 3/26/2001 - |
| 20-21-124-013-0000 | 715 W 66TH PL | Owned by City | - | RT-4 | 6 ENGLEWOOD | Partially Verified | - |
| 20-21-123-017-0000 | 722 W 66TH PL | Owned by City | - | RT-4 | 6 ENGLEWOOD | Verified | 11/9/2012 - |
| 20-28-107-001-0000 | 7101 S EGGLESTON AVE | Owned by City | - | RT-4 | 6 ENGLEWOOD | Verified | 10/9/1998 - |
| 20-27-205-015-0000 | 7149 S CHAMPLAIN AVE | Owned by City | - | RS-3 | 6 GREATER GRAND CROSSING | Verified | 4/4/2000 - |
| 20-21-128-004-0000 20-20-227-023-0000 | 6641 S PARNELL AVE 6612 S MORGAN ST | Owned by City Owned by City | - | RT-4 RS-3 | 6 ENGLEWOOD 6 ENGLEWOOD | Partially Verified Verified | 11/28/2017 - |
| | 5 | 5 miles by City | | | 5 2.1022.1000 | · c····cu | 11/20/2017 - |

| 20-29-201-034-0000 20-28-219-008-0000 20-28-226-051-0000 | | | | | | | |
|------------------------------------------------------------------------------------------------------------------------------------------------------------------------------------------------------------------------------------------------------------------------------------------------------------------------------------------------------------------------------------------------------------------------------------------------------------------------------------------------------------------------------------------------------------------------------------------------------------------------------------------------------------------------------------------------------------------------------------------------------------------------------------------------------------------------------------------------------------------------------------------------------------------------------------------------------------------|--------------------------------------------------------------------------------------------------------------------------------------------------------------------------------------------------------------------------------------------------------------------------------------------------------------------------------------------------------------------------------------------------------------------------------------------------------------------------------------------------------------------------------------------------------------------------------------------------------------------------------------------------------------------------------------------------------------------------------------------------------------------------------------------------------------------------------------------------------------------------------------------------------------------------------------------------------------------------------------------------------------------------------------------------------------------------------------------------------------------------------------------------------------------------------------------------------------------------------------------------------------------------------------------------------------------------------------------------------------------------------------------------------------------------------------------------------------------------------------------------------------------------------------------------------------------------------------------------------------------------------------------------------------------------------------------------------------------------------------------------------------------------------------------------------------------------------------------------------------------------------------------------------------------------------------------------------------------------------------------------------------------------------------------------------------------------------------------------------------------------------|-----------------------------------------------------------------------------------------------------------------------------------------------------------------------------------------------------------------------------------------------------------------------------------------------------------------------------------------------------------------------------------------------------------------------------------------------------------------------------------------------------------------------------------------------------------------------------------------------------------------------------------------------------------------------------------------------------------------------------------------------------------------------------------------------------------------------------------------------------------------------------------------------------------------------------------------------------------------------------------------------------------------------------------------------------------------------------------------------------------------------|-----------------------|----------------------------------------------------------------------------------------------------------------------------------------|-------------------------------------------------------------------------------------------------------------------------------------------------------------------------------------------------------------------------------------------------------------------------------------------------------------------------------------------------------------------------------------------------------------------------------------------------------------------------------------------------------------------------------------------------------------------------------------------------------------------------------------------------------------------------------------------------------------------------------------------------------------------------------------------------------------------------------------------------------------------------------------------------------------------------------------------------------------------------------------------------------------------------------------------------------------------------------------------------------------------------------|----------------------------------------------------------------------------------------------------------------------------------------------------------------------------------------------------------------------------------------------------------------------------------------------------------------------------------------------------------------------------------------------------------------------------------------------------------------------------------------------------------------------------------------------------------------------------------------------------------------------------------------------------------------------------------------------------------------------------------------------------------------------------------------------------------------------------------------------------------------------------------------------------------------------------------------------------------------------------------------------------------------------------------------------------------------------------------------------------------------------------------------------------------------------------------------------------------------------------------------------------------------------------------------------------------------------------------------------------------------------------------------------------------------------------------------------------------------------------------------------------------------------------------------------------------------------------------------------------------------------------------------------------------------------------------------------------------------------------------------------------------------------------------------------------------------------------------------------------------------------------------------------------------------------------------------------------------------------------------------------------------------------------------------------------------------------------------------------------------------------------------------------------------------------------------------------------------------------------------------------------------------------------------------------------------------------------------------------------------------------------------------------------------------------------------------------------------------------------------|------------------------------------------------------------------------------------------------------------------------------------------------------------------------------------------------------------------------------------------------------------------------------------------------------------------------------------------------------------------------------------------------------------------------------------------------------------------------------------------------------------------------------------------------------------------------------------------------------------------------------------------------------------------------------------------------------------------------------------------------------------------------------------------------------------------------------------------------------------------------------------------------------------------------------------------------------------------------------------------------------------------------------------------------------------------------------------------------------------------------------------------------------------------------------------------------------------------------------------------------------------------------------------------------------------------------------------------------------------------------------------------------------------------------------------------------------------------------------------------------------------------------------------------------------|
| | 7136 S ABERDEEN ST | Owned by City | - | RS-3 | 6 ENGLEWOOD | Unverified | - |
| | 7316 S VINCENNES AVE 7359 S VINCENNES AVE | Owned by City Owned by City | - | B3-2 RT-4 | 6 GREATER GRAND CROSSING 6 GREATER GRAND CROSSING | Unverified Unverified | - |
| 20-29-209-003-0000 | 7205 S MAY ST | Owned by City | - | RS-3 | 6 ENGLEWOOD | Unverified | |
| 20-28-122-010-0000 | 7432 S PARNELL AVE | Owned by City | - | RS-3 | 6 ENGLEWOOD | Unverified | - |
| 20-28-200-006-0000 | 7120 S HARVARD AVE | Owned by City | - | RT-4 | 6 GREATER GRAND CROSSING | Unverified | - |
| 20-28-305-020-0000 | 7524 S EGGLESTON AVE | Owned by City | - | RT-4 | 6 GREATER GRAND CROSSING | Unverified | |
| 20-28-306-017-0000 | 7504 S STEWART AVE | Owned by City | - | RT-4 | 6 GREATER GRAND CROSSING | Unverified | |
| 20-28-309-004-0000 | 7609 S UNION AVE | Owned by City | - | RS-3 | 6 AUBURN GRESHAM | Unverified | - |
| 20-28-203-021-0000 | 7140 S WENTWORTH AVE | Owned by City | - | RT-4 | 6 GREATER GRAND CROSSING | Unverified | |
| 20-28-208-008-0000 | 7231 S STEWART AVE | Owned by City | - | RT-4 | 6 GREATER GRAND CROSSING | Unverified | |
| 20-29-108-011-0000 | 1307 W 71ST PL | Owned by City | - | RS-2 | 6 WEST ENGLEWOOD | Unverified | - |
| 20-28-210-026-0000 | 7246 S YALE AVE | Owned by City | - | RT-4 | 6 GREATER GRAND CROSSING | Unverified | - |
| 20-21-324-029-0000 | 7024 S WALLACE ST | Owned by City | - | RS-3 | 6 ENGLEWOOD | Unverified | - |
| 20-21-316-034-0000 | 6946 S WALLACE ST 7035 S EGGLESTON AVE | Owned by City | - | RS-3 RT-4 | 6 ENGLEWOOD 6 ENGLEWOOD | Unverified Unverified | - |
| 20-21-328-014-0000 20-21-301-014-0000 | 6747 S EMERALD AVE | Owned by City Owned by City | - | RT-4 | 6 ENGLEWOOD | Unverified | - |
| 20-22-206-022-0000 | 7336 S EVANS AVE | Owned by City | _ | RS-3 | 6 GREATER GRAND CROSSING | Unverified | |
| 20-21-306-035-0000 | 744 W 69TH ST | Owned by City | - | B3-2 | 6 ENGLEWOOD | Unverified | _ |
| 20-20-219-018-0000 | 6551 S CARPENTER ST | Owned by City | - | RS-3 | 6 ENGLEWOOD | Unverified | |
| 20-20-416-015-0000 | 6951 S RACINE AVE | Owned by City | - | B1-1 | 6 ENGLEWOOD | Unverified | |
| 20-27-214-014-0000 | 7235 S LANGLEY AVE | Owned by City | - | RS-3 | 6 GREATER GRAND CROSSING | Unverified | |
| 20-21-423-013-0000 | 7010 S PERRY AVE | Owned by City | - | RS-3 | 6 GREATER GRAND CROSSING | Unverified | - |
| 20-22-421-038-0000 | 7040 S RHODES AVE | Owned by City | - | RS-3 | 6 GREATER GRAND CROSSING | Unverified | - |
| 20-20-419-007-0000 | 1011 W 69TH ST | Owned by City | - | RS-3 | 6 ENGLEWOOD | Unverified | - |
| 20-28-106-013-0000 | 7155 S NORMAL BLVD | Owned by City | - | RT-4 | 6 ENGLEWOOD | Unverified | |
| 20-21-317-011-0000 | 6938 S PARNELL AVE | Owned by City | - | RT-4 | 6 ENGLEWOOD | Verified | 3/17/2000 - |
| 20-20-219-022-0000 | 6500 S MORGAN ST | Owned by City | - | RS-3 RS-3 | 6 ENGLEWOOD | Partially Verified | - |
| 20-20-228-017-0000 20-20-230-002-0000 | 6645 S MORGAN ST 6603 S PEORIA ST | Owned by City Owned by City | - | RS-3 | 6 ENGLEWOOD 6 ENGLEWOOD | Unverified Unverified | |
| 20-21-125-009-0000 | 649 W 66TH ST | Owned by City | - | RT-4 | 6 ENGLEWOOD | Unverified | |
| 20-20-222-018-0000 | 6545 S PEORIA ST | Owned by City | _ | RS-3 | 6 ENGLEWOOD | Unverified | |
| 20-20-220-034-0000 | 6521 S SANGAMON ST | Owned by City | - | RS-3 | 6 ENGLEWOOD | Unverified | _ |
| 20-21-125-035-0000 | 6638 S LOWE AVE | Owned by City | - | RT-4 | 6 ENGLEWOOD | Partially Verified | _ |
| 20-21-126-028-0000 | 6624 S PARNELL AVE | Owned by City | - | RT-4 | 6 ENGLEWOOD | Partially Verified | |
| 20-21-416-038-0000 | 6911 S PERRY AVE | Owned by City | - | RS-3 | 6 GREATER GRAND CROSSING | Unverified | |
| 20-28-108-014-0000 | 7235 S HALSTED ST | Owned by City | - | B1-2 | 6 ENGLEWOOD | Unverified | - |
| 20-28-200-013-0000 | 7138 S HARVARD AVE | Owned by City | - | RT-4 | 6 GREATER GRAND CROSSING | Unverified | - |
| 20-27-206-023-0000 | 708 E 72ND ST | Owned by City | - | RS-3 | 6 GREATER GRAND CROSSING | Unverified | - |
| 20-28-324-013-0000 | 7839 S LOWE AVE | Owned by City | - | RS-3 | 6 AUBURN GRESHAM | Unverified | |
| 20-28-209-011-0000 | 7239 S HARVARD AVE | Owned by City | - | RM-5 | 6 GREATER GRAND CROSSING | Unverified | - |
| 20-21-324-026-0000 | 7018 S WALLACE ST | Owned by City | - | RS-3 | 6 ENGLEWOOD | Unverified | - |
| 20-21-308-020-0000 | 6820 S LOWE AVE | Owned by City | - | RT-4 | 6 ENGLEWOOD | Unverified | - |
| 20-20-327-035-0000 | 7042 S LOOMIS BLVD | Owned by City | - | RS-3 | 6 WEST ENGLEWOOD | Unverified | - |
| 20-21-326-035-0000 | 7056 S NORMAL BLVD 6633 S PERRY AVE | Owned by City Owned by City | - | RT-4 RS-3 | 6 ENGLEWOOD 6 GREATER GRAND CROSSING | Unverified Unverified | - |
| 20-21-218-012-0000 20-22-315-001-0000 | 6901 S INDIANA AVE | Owned by City | - | B3-1 | 6 GREATER GRAND CROSSING | Unverified | |
| 20-21-302-026-0000 | 6714 S LOWE AVE | Owned by City | _ | RT-4 | 6 ENGLEWOOD | Unverified | |
| 20-21-303-013-0000 | 6722 S PARNELL AVE | Owned by City | - | RT-4 | 6 ENGLEWOOD | Unverified | _ |
| 20-22-414-017-0000 | 6949 S DR MARTIN LUTHER KING JR DR | Owned by City | - | RS-3 | 6 GREATER GRAND CROSSING | Unverified | _ |
| 20-21-307-025-0000 | 6828 S UNION AVE | Owned by City | - | RT-4 | 6 ENGLEWOOD | Unverified | |
| 20-21-308-004-0000 | 6817 S UNION AVE | Owned by City | - | RT-4 | 6 ENGLEWOOD | Unverified | |
| 20-20-419-001-0000 | 1025 W 69TH ST | Owned by City | - | RS-3 | 6 ENGLEWOOD | Unverified | - |
| 20-27-231-022-0000 | 7422 S COTTAGE GROVE AVE | Owned by City | - | B3-2 | 6 GREATER GRAND CROSSING | Unverified | - |
| 20-20-227-026-0000 | 6624 S MORGAN ST | Owned by City | - | RS-3 | 6 ENGLEWOOD | Unverified | - |
| 20-20-430-024-0000 | 7036 S GREEN ST | Owned by City | - | RT-4 | 6 ENGLEWOOD | Unverified | |
| 20-28-105-003-0000 | 7127 S PARNELL AVE | Owned by City | - | RT-4 | 6 ENGLEWOOD | Unverified | - |
| 20-20-219-023-0000 | 6502 S MORGAN ST | Owned by City | - | RS-3 | 6 ENGLEWOOD | Partially Verified | - |
| 20-21-125-020-0000 | 6612 S LOWE AVE | Owned by City | - | RT-4 | 6 ENGLEWOOD | Unverified | - |
| 20-21-125-008-0000 20-20-221-020-0000 | 651 W 66TH ST 6549 S SANGAMON ST | Owned by City Owned by City | - | RT-4 RS-3 | 6 ENGLEWOOD 6 ENGLEWOOD | Unverified Unverified | - |
| 20-20-221-020-0000 | 6634 S UNION AVE | Owned by City | - | RT-4 | 6 ENGLEWOOD | Partially Verified | - |
| | | | | RT-4 | 0 11101111000 | | |
| 20-21-126-039-0000 | | | | | 6 ENGLEWOOD | | |
| 20-21-126-039-0000 20-21-129-024-0000 | 6600 S PARNELL AVE | Owned by City | - | | 6 ENGLEWOOD 6 ENGLEWOOD | Partially Verified | |
| 20-21-126-039-0000 20-21-129-024-0000 20-20-423-016-0000 | | | - | PD 336 RT-4 | 6 ENGLEWOOD 6 ENGLEWOOD 6 ENGLEWOOD | | - - - 12/6/1979 - |
| 20-21-129-024-0000 | 6600 S PARNELL AVE 411 W 66TH ST | Owned by City Owned by City | - | PD 336 | 6 ENGLEWOOD | Partially Verified Partially Verified | 12/6/1979 - |
| 20-21-129-024-0000 20-20-423-016-0000 | 6600 S PARNELL AVE 411 W 66TH ST 6951 S GREEN ST | Owned by City Owned by City Owned by City | - | PD 336 RT-4 | 6 ENGLEWOOD 6 ENGLEWOOD | Partially Verified Partially Verified Verified | 12/6/1979 |
| 20-21-129-024-0000 20-20-423-016-0000 20-28-223-013-0000 | 6600 S PARNELL AVE 411 W 66TH ST 6951 S GREEN ST 7439 S STEWART AVE | Owned by City Owned by City Owned by City Owned by City | - | PD 336 RT-4 RT-4 | 6 ENGLEWOOD 6 ENGLEWOOD 6 GREATER GRAND CROSSING | Partially Verified Partially Verified Verified Unverified | 12/6/1979 |
| 20-21-129-024-0000 20-20-423-016-0000 20-28-223-013-0000 20-28-125-016-0000 20-28-200-001-0000 20-28-309-029-0000 | 6600 S PARNELL AVE 411 W 66TH ST 6951 S GREEN ST 7439 S STEWART AVE 7400 S STEWART AVE 7101 S STEWART AVE 7640 S LOWE AVE | Owned by City Owned by City Owned by City Owned by City Owned by City Owned by City Owned by City | - - - - | PD 336 RT-4 RT-4 RT-4 B3-2 RS-3 | 6 ENGLEWOOD 6 ENGLEWOOD 6 GREATER GRAND CROSSING 6 GREATER GRAND CROSSING 6 GREATER GRAND CROSSING 6 AUBURN GRESHAM | Partially Verified Partially Verified Verified Unverified Unverified Unverified Unverified | 12/6/1979 - |
| 20-21-129-024-0000 20-20-423-016-0000 20-28-223-013-0000 20-28-125-016-0000 20-28-200-001-0000 20-28-309-0000 20-28-309-0000 | 6600 S PARNELL AVE 411 W 66TH ST 6951 S GREEN ST 7439 S STEWART AVE 7400 S STEWART AVE 7101 S STEWART AVE 7640 S LOWE AVE 7835 S LOWE AVE | Owned by City Owned by City | | PD 336 RT-4 RT-4 RT-4 B3-2 RS-3 | 6 ENGLEWOOD 6 ENGLEWOOD 6 GREATER GRAND CROSSING 6 GREATER GRAND CROSSING 6 GREATER GRAND CROSSING 6 AUBURN GRESHAM 6 AUBURN GRESHAM | Partially Verified Partially Verified Verified Unverified Unverified Unverified Unverified Unverified | 12/6/1979 - |
| 20-21-129-024-0000 20-20-423-016-0000 20-28-223-013-0000 20-28-125-016-0000 20-28-200-001-0000 20-28-309-029-0000 20-28-324-012-0000 20-28-324-012-0000 | 6600 S PARNELL AVE 411 W 66TH ST 6951 S GREEN ST 7439 S STEWART AVE 7400 S STEWART AVE 7101 S STEWART AVE 7640 S LOWE AVE 7551 S PERRY AVE | Owned by City | - - - | PD 336 RT-4 RT-4 RT-4 B3-2 RS-3 RS-3 | 6 ENGLEWOOD 6 ENGLEWOOD 6 GREATER GRAND CROSSING 6 GREATER GRAND CROSSING 6 GREATER GRAND CROSSING 6 AUBURN GRESHAM 6 AUBURN GRESHAM 6 GREATER GRAND CROSSING | Partially Verified Partially Verified Verified Unverified Unverified Unverified Unverified Unverified Unverified | 12/6/1979 - |
| 20-21-129-024-0000 20-20-423-016-0000 20-28-223-013-0000 20-28-125-016-0000 20-28-309-029-0000 20-28-309-029-0000 20-28-324-012-0000 20-28-326-018-0000 20-28-317-015-0000 | 6600 S PARNELL AVE 411 W 66TH ST 6951 S GREEN ST 7439 S STEWART AVE 7400 S STEWART AVE 7101 S STEWART AVE 7640 S LOWE AVE 7835 S LOWE AVE 75151 S PERRY AVE 7757 S LOWE AVE | Owned by City Owned by City | | PD 336 RT-4 RT-4 RT-4 B3-2 RS-3 RS-3 RS-3 | 6 ENGLEWOOD 6 ENGLEWOOD 6 GREATER GRAND CROSSING 6 GREATER GRAND CROSSING 6 GREATER GRAND CROSSING 6 AUBURN GRESHAM 6 AUBURN GRESHAM 6 GREATER GRAND CROSSING 6 AUBURN GRESHAM 6 AUBURN GRESHAM | Partially Verified Partially Verified Verified Unverified Unverified Unverified Unverified Unverified Unverified Unverified Unverified | |
| 20-21-129-024-0000 20-20-423-016-0000 20-28-223-013-0000 20-28-125-016-0000 20-28-200-001-0000 20-28-200-001-0000 20-28-324-012-0000 20-28-317-015-0000 20-28-317-015-0000 20-21-306-022-0000 | 6600 S PARNELL AVE 411 W 66TH ST 6951 S GREEN ST 7439 S STEWART AVE 7400 S STEWART AVE 7101 S STEWART AVE 7640 S LOWE AVE 7835 S LOWE AVE 7151 S PERRY AVE 7757 S LOWE AVE 6808 S EMERALD AVE | Owned by City Owned by City | - - - | PD 336 RT-4 RT-4 RT-4 B3-2 RS-3 RS-3 RS-3 RT-4 RT-4 | 6 ENGLEWOOD 6 ENGLEWOOD 6 GREATER GRAND CROSSING 6 GREATER GRAND CROSSING 6 GREATER GRAND CROSSING 6 AUBURN GRESHAM 6 AUBURN GRESHAM 6 GREATER GRAND CROSSING 6 AUBURN GRESHAM 6 ENGLEWOOD | Partially Verified Partially Verified Verified Unverified Unverified Unverified Unverified Unverified Unverified Unverified Unverified Verified | 12/6/1979 - |
| 20-21-129-024-0000 20-20-423-016-0000 20-28-223-013-0000 20-28-125-016-0000 20-28-200-001-0000 20-28-309-029-0000 20-28-324-012-0000 20-28-324-012-0000 20-28-317-015-0000 20-21-306-022-0000 20-20-319-006-0000 | 6600 S PARNELL AVE 411 W 66TH ST 6951 S GREEN ST 7439 S STEWART AVE 7400 S STEWART AVE 7101 S STEWART AVE 7640 S LOWE AVE 7535 S LOWE AVE 7151 S PERRY AVE 7757 S LOWE AVE 6808 S EMERALD AVE 1413 W 69TH ST | Owned by City | - - - | PD 336 RT-4 RT-4 RT-4 B3-2 RS-3 RS-3 RS-3 RT-4 RT-4 | 6 ENGLEWOOD 6 ENGLEWOOD 6 ENGLETER GRAND CROSSING 6 GREATER GRAND CROSSING 6 GREATER GRAND CROSSING 6 AUBURN GRESHAM 6 AUBURN GRESHAM 6 GREATER GRAND CROSSING 6 AUBURN GRESHAM 6 GREATER GRAND CROSSING 6 AUBURN GRESHAM 6 ENGLEWOOD 6 WEST ENGLEWOOD | Partially Verified Partially Verified Verified Unverified Unverified Unverified Unverified Unverified Unverified Unverified Unverified Unverified Unverified | |
| 20-21-129-024-0000 20-20-423-016-0000 20-28-223-013-0000 20-28-125-016-0000 20-28-125-016-0000 20-28-309-029-0000 20-28-324-012-0000 20-28-317-015-0000 20-21-306-0022-0000 20-20-319-006-0000 20-20-319-006-0000 20-20-323-023-0000 | 6600 S PARNELL AVE 411 W 66TH ST 6951 S GREEN ST 7439 S STEWART AVE 7400 S STEWART AVE 7101 S STEWART AVE 7640 S LOWE AVE 7835 S LOWE AVE 7151 S PERRY AVE 7757 S LOWE AVE 6808 S EMERALD AVE | Owned by City | - - - | PD 336 RT-4 RT-4 RT-4 B3-2 RS-3 RS-3 RS-3 RT-4 RT-4 | 6 ENGLEWOOD 6 ENGLEWOOD 6 GREATER GRAND CROSSING 6 GREATER GRAND CROSSING 6 GREATER GRAND CROSSING 6 AUBURN GRESHAM 6 AUBURN GRESHAM 6 AUBURN GRESHAM 6 EREATER GRAND CROSSING 6 AUBURN GRESHAM 6 ENGLEWOOD 6 WEST ENGLEWOOD | Partially Verified Partially Verified Verified Unverified Unverified Unverified Unverified Unverified Unverified Unverified Unverified Verified | |
| 20-21-129-024-0000 20-20-423-016-0000 20-28-223-013-0000 20-28-125-016-0000 20-28-200-001-0000 20-28-309-029-0000 20-28-324-012-0000 20-28-324-012-0000 20-28-317-015-0000 20-21-306-022-0000 20-20-319-006-0000 | 6600 S PARNELL AVE 411 W 66TH ST 6951 S GREEN ST 7439 S STEWART AVE 7400 S STEWART AVE 7400 S STEWART AVE 7640 S LOWE AVE 7835 S LOWE AVE 7835 S LOWE AVE 7757 S LOWE AVE 6808 S EMERALD AVE 1413 W 69TH ST 6934 S RACINE AVE | Owned by City | - - - | PD 336 RT-4 RT-4 RT-4 B3-2 RS-3 RS-3 RS-3 RT-4 RT-4 RS-3 B1-1 | 6 ENGLEWOOD 6 ENGLEWOOD 6 ENGLETER GRAND CROSSING 6 GREATER GRAND CROSSING 6 GREATER GRAND CROSSING 6 AUBURN GRESHAM 6 AUBURN GRESHAM 6 GREATER GRAND CROSSING 6 AUBURN GRESHAM 6 GREATER GRAND CROSSING 6 AUBURN GRESHAM 6 ENGLEWOOD 6 WEST ENGLEWOOD | Partially Verified Partially Verified Verified Unverified Unverified Unverified Unverified Unverified Unverified Unverified Unverified Unverified Unverified Unverified Unverified Unverified Unverified Unverified Unverified Unverified Unverified Unverified Unverified Unverified Unverified Unverified Unverified Unverified Unverified Unverified Unverified Unverified Unverified Unverified Unverified Unverified Unverified Unverified Unverified Unverified Unverified Unverified Unverified Unverified Unverified Unverified Unverified Unverified Unverified Unverified Unverified Unverified Unverified Unverified Unverified Unverified Unverified Unverified Unverified Unverified Unverified Unverified Unverified Unverified Unverified Unverified Unverified Unverified Unverified Unverified Unverified Unverified Unverified Unverified Unverified Unverified Unverified Unverified Unverified Unverified Unverified Unverified Unverified Unverified Unverified Unverified Unverified Unverified Unverified Unverified Unverified Unverified Unverified Unverified Unverified Unverified Unverified Unverified Unverified Unverified Unverified Unverified Unverified Unverified Unverified Unverified Unverified Unverified Unverified Unverified Unverified Unverified Unverified Unverified Unverified Unverified Unverified Unverified Unverified Unverified Unverified Unverified Unverified Unverified Unverified Unverified Unverified Unverified Unverified Unverified Unverified Unverified Unverified Unverified Unverified Unverified Unverified Unverified Unverified Unverified Unverified Unverified Unverified Unverified Unverified Unverified Unverified Unverified Unverified Unverified Unverified Unverified Unverified Unverified Unverified Unverified Unverified Unverified Unverified Unverified Unverified Unverified Unverified Unverified Unverified Unverified Unverified Unverified Unverified Unve | |
| 20-21-129-024-0000 20-20-423-016-0000 20-28-223-013-0000 20-28-125-016-0000 20-28-200-001-0000 20-28-309-029-0000 20-28-324-012-0000 20-28-317-015-0000 20-28-317-015-0000 20-21-306-022-0000 20-20-319-006-0000 20-20-319-006-0000 20-21-308-006-0000 20-21-308-006-0000 20-21-308-010-0000 | 6600 S PARNELL AVE 411 W 66TH ST 6951 S GREEN ST 7439 S STEWART AVE 7400 S STEWART AVE 7101 S STEWART AVE 7640 S LOWE AVE 7835 S LOWE AVE 7151 S PERRY AVE 7757 S LOWE AVE 6808 S EMERALD AVE 1413 W 69TH ST 6934 S RACINE AVE 6839 S UNION AVE | Owned by City | - - - - - | PD 336 RT-4 RT-4 RT-4 B3-2 RS-3 RS-3 RS-3 RT-4 RT-4 RS-3 B1-1 RT-4 | 6 ENGLEWOOD 6 ENGLEWOOD 6 GREATER GRAND CROSSING 6 GREATER GRAND CROSSING 6 GREATER GRAND CROSSING 6 AUBURN GRESHAM 6 AUBURN GRESHAM 6 GREATER GRAND CROSSING 6 AUBURN GRESHAM 6 GREATER GRAND CROSSING 6 AUBURN GRESHAM 6 ENGLEWOOD 6 WEST ENGLEWOOD 6 ENGLEWOOD 6 ENGLEWOOD 6 ENGLEWOOD | Partially Verified Partially Verified Verified Unverified | |
| 20-21-129-024-0000 20-20-423-016-0000 20-28-223-013-0000 20-28-125-016-0000 20-28-200-001-0000 20-28-200-001-0000 20-28-324-012-0000 20-28-326-018-0000 20-28-306-018-0000 20-28-319-006-0000 20-20-319-006-0000 20-20-308-3023-0000 20-21-308-006-0000 | 6600 S PARNELL AVE 411 W 66TH ST 6951 S GREEN ST 7439 S STEWART AVE 7400 S STEWART AVE 7101 S STEWART AVE 7640 S LOWE AVE 7835 S LOWE AVE 7835 S LOWE AVE 7575 S LOWE AVE 6808 S EMERALD AVE 1413 W 69TH ST 6934 S RACINE AVE 6723 S UNION AVE | Owned by City | - - - - - | PD 336 RT-4 RT-4 RT-4 B3-2 RS-3 RS-3 RS-3 RT-4 RT-4 RS-3 B1-1 RT-4 | 6 ENGLEWOOD 6 ENGLEWOOD 6 GREATER GRAND CROSSING 6 GREATER GRAND CROSSING 6 GREATER GRAND CROSSING 6 GREATER GRAND CROSSING 6 AUBURN GRESHAM 6 AUBURN GRESHAM 6 GREATER GRAND CROSSING 6 AUBURN GRESHAM 6 ENGLEWOOD 6 WEST ENGLEWOOD 6 ENGLEWOOD 6 ENGLEWOOD | Partially Verified Partially Verified Verified Unverified | |
| 20-21-129-024-0000 20-20-423-016-0000 20-28-223-013-0000 20-28-125-016-0000 20-28-125-016-0000 20-28-309-029-0000 20-28-324-012-0000 20-28-317-015-0000 20-21-306-0022-0000 20-20-319-006-0000 20-21-308-005-0000 20-21-308-005-0000 20-21-308-005-0000 20-21-308-005-0000 20-21-308-005-0000 20-21-308-005-0000 20-21-308-005-0000 20-21-308-005-0000 20-21-308-005-0000 | 6600 S PARNELL AVE 411 W 66TH ST 6951 S GREEN ST 7439 S STEWART AVE 7400 S STEWART AVE 7400 S LOWE AVE 7835 S LOWE AVE 7835 S LOWE AVE 7757 S LOWE AVE 7757 S LOWE AVE 6808 S EMERALD AVE 1413 W 69TH ST 6934 S RACINE AVE 6723 S UNION AVE 6733 S UNION AVE 6339 S UNION AVE 7033 S ADA ST | Owned by City | - - - - - | PD 336 RT-4 RT-4 B3-2 RS-3 RS-3 RT-4 RT-4 RS-3 B1-1 RT-4 RT-4 RS-3 RT-4 | 6 ENGLEWOOD 6 ENGLEWOOD 6 GREATER GRAND CROSSING 6 GREATER GRAND CROSSING 6 GREATER GRAND CROSSING 6 AUBURN GRESHAM 6 AUBURN GRESHAM 6 GREATER GRAND CROSSING 6 AUBURN GRESHAM 6 GREATER GRAND CROSSING 6 AUBURN GRESHAM 6 ENGLEWOOD 6 WEST ENGLEWOOD 6 ENGLEWOOD | Partially Verified Partially Verified Verified Unverified | |
| 20-21-129-024-0000 20-20-423-016-0000 20-28-213-013-0000 20-28-125-016-0000 20-28-200-001-0000 20-28-300-01-0000 20-28-324-012-0000 20-28-334-012-0000 20-28-317-015-0000 20-21-306-002-0000 20-21-308-0010-0000 20-21-308-010-0000 20-21-308-010-0000 20-20-329-013-0000 20-21-308-010-0000 20-21-328-036-0000 20-21-328-036-0000 20-21-328-036-0000 20-21-328-036-0000 | 6600 S PARNELL AVE 411 W 66TH ST 6951 S GREEN ST 7439 S STEWART AVE 7400 S STEWART AVE 7400 S LOWE AVE 7835 S LOWE AVE 7835 S LOWE AVE 7757 S LOWE AVE 7757 S LOWE AVE 46808 S EMERALD AVE 4113 W 69TH ST 6934 S RACINE AVE 6723 S UNION AVE 6733 S UNION AVE 7033 S ADA ST 6748 S SANGAMON ST 6615 S STEWART AVE 7052 S STEWART AVE | Owned by City | | PD 336 RT-4 RT-4 RT-4 B3-2 RS-3 RS-3 RT-4 RS-3 B1-1 RT-4 RS-3 RT-4 RT-4 RT-4 RT-4 | 6 ENGLEWOOD 6 ENGLEWOOD 6 GREATER GRAND CROSSING 6 GREATER GRAND CROSSING 6 GREATER GRAND CROSSING 6 GREATER GRAND CROSSING 6 AUBURN GRESHAM 6 AUBURN GRESHAM 6 GREATER GRAND CROSSING 6 AUBURN GRESHAM 6 ENGLEWOOD 6 WEST ENGLEWOOD 6 ENGLEWOOD | Partially Verified Partially Verified Verified Unverified | |
| 20-21-129-024-0000 20-20-423-016-0000 20-28-213-016-0000 20-28-125-016-0000 20-28-200-001-0000 20-28-200-001-0000 20-28-206-018-0000 20-28-206-018-0000 20-28-206-018-0000 20-21-306-022-0000 20-20-319-006-0000 20-21-308-010-0000 20-21-308-010-0000 20-21-308-010-0000 20-21-308-010-0000 20-21-308-010-0000 20-21-308-010-0000 20-21-308-010-0000 20-21-214-006-0000 20-21-214-006-0000 20-21-214-006-0000 20-21-400-0010000 | 6600 S PARNELL AVE 411 W 66TH ST 7439 S STEWART AVE 7400 S STEWART AVE 7400 S STEWART AVE 7610 S LOWE AVE 7835 S LOWE AVE 7835 S LOWE AVE 7757 S LOWE AVE 7757 S LOWE AVE 6808 S EMERALD AVE 413 W 69TH ST 6934 S RACINE AVE 6839 S UNION AVE 6839 S UNION AVE 6339 S UNION AVE 6335 S STEWART AVE 6705 S STEWART AVE 6705 S STEWART AVE 6707 S STEWART AVE | Owned by City | | PD 336 RT-4 RT-4 RT-4 B3-2 RS-3 RS-3 RS-3 RT-4 RT-4 RT-4 RT-4 RT-4 RT-4 RT-4 RT-4 | 6 ENGLEWOOD 6 ENGLEWOOD 6 ENGLEMOOD 6 GREATER GRAND CROSSING 6 GREATER GRAND CROSSING 6 GREATER GRAND CROSSING 6 GREATER GRAND CROSSING 6 AUBURN GRESHAM 6 AUBURN GRESHAM 6 GREATER GRAND CROSSING 6 AUBURN GRESHAM 6 ENGLEWOOD 6 WEST ENGLEWOOD 6 ENGLEWOOD | Partially Verified Partially Verified Verified Unverified | |
| 20-21-129-024-0000 20-20-423-016-0000 20-28-213-013-0000 20-28-2125-016-0000 20-28-200-001-0000 20-28-309-029-0000 20-28-324-012-0000 20-28-317-015-0000 20-28-317-015-0000 20-21-319-006-0000 20-20-319-006-0000 20-21-318-006-0000 20-21-318-006-0000 20-21-318-006-0000 20-21-318-006-0000 20-21-318-006-0000 20-21-328-013-0000 20-21-328-036-0000 20-21-328-036-0000 20-21-328-036-0000 20-21-328-036-0000 20-21-218-010-0000 20-21-218-010-0000 | 6600 S PARNELL AVE 411 W 66TH ST 6951 S GREEN ST 7439 S STEWART AVE 7400 S STEWART AVE 7400 S STEWART AVE 7610 S LOWE AVE 7835 S LOWE AVE 6808 S EMERALD AVE 1413 W 69TH ST 6934 S RACINE AVE 6828 S UNION AVE 6839 S UNION AVE 7033 S ADA ST 6748 S SANGAMON ST 6615 S STEWART AVE 7052 S STEWART AVE 6707 S STEWART AVE 6625 S PERRY AVE | Owned by City | | PD 336 RT-4 RT-4 RT-4 RT-4 RS-3 RS-3 RS-3 RT-4 RS-3 RT-4 RS-3 RT-4 RT-4 RS-3 RT-4 RT-4 RS-3 RT-4 RS-3 | 6 ENGLEWOOD 6 ENGLEWOOD 6 ENGLEWOOD 6 GREATER GRAND CROSSING 6 GREATER GRAND CROSSING 6 GREATER GRAND CROSSING 6 AUBURN GRESHAM 6 AUBURN GRESHAM 6 GREATER GRAND CROSSING 6 AUBURN GRESHAM 6 ENGLEWOOD 6 WEST ENGLEWOOD 6 WEST ENGLEWOOD 6 ENGLEWOOD 6 WEST ENGLEWOOD 6 GREATER GRAND CROSSING | Partially Verified Partially Verified Verified Unverified | |
| 20-21-129-024-0000 20-20-423-016-0000 20-28-213-013-0000 20-28-125-016-0000 20-28-200-001-0000 20-28-304-001-0000 20-28-304-012-0000 20-28-317-015-0000 20-21-306-0022-0000 20-21-308-0010-0000 20-21-308-010-0000 20-21-308-010-0000 20-21-308-010-0000 20-21-328-036-0000 20-21-328-036-0000 20-21-328-036-0000 20-21-328-036-0000 20-21-328-036-0000 20-21-340-0010000 20-21-340-0010000 20-21-340-0010000 20-21-310-0000 20-21-310-00000 20-21-310-00000 20-21-310-00000 20-21-310-00000 20-21-310-00000 20-21-310-00000 20-21-310-000000000000000000000000000000 | 6600 S PARNELL AVE 411 W 66TH ST 7439 S STEWART AVE 7400 S STEWART AVE 7400 S STEWART AVE 7610 S LOWE AVE 7835 S LOWE AVE 7757 S LOWE AVE 7757 S LOWE AVE 6800 S EMERALD AVE 1413 W 69TH ST 6934 S RACINE AVE 6723 S UNION AVE 6733 S UNION AVE 7033 S ADA ST 6748 S SANGAMON ST 6615 S STEWART AVE 7052 S STEWART AVE 6707 S STEWART AVE 6707 S STEWART AVE 6716 S NORMAL BLVD | Owned by City | | PD 336 RT-4 RT-4 RT-4 RT-4 RT-6 RT-9 RT-9 RT-9 RT-9 RT-9 RT-9 RT-9 RT-9 | 6 ENGLEWOOD 6 ENGLEWOOD 6 GREATER GRAND CROSSING 6 GREATER GRAND CROSSING 6 GREATER GRAND CROSSING 6 GREATER GRAND CROSSING 6 AUBURN GRESHAM 6 AUBURN GRESHAM 6 ENGLEWOOD 6 WEST ENGLEWOOD 6 WEST ENGLEWOOD 6 GREATER GRAND CROSSING 6 GREATER GRAND CROSSING | Partially Verified Partially Verified Verified Unverified | |
| 20-21-129-024-0000 20-20-423-016-0000 20-28-213-016-0000 20-28-125-016-0000 20-28-200-001-0000 20-28-200-001-0000 20-28-206-018-0000 20-28-324-012-0000 20-28-324-012-0000 20-21-306-022-0000 20-21-306-022-0000 20-21-308-010-0000 20-21-308-010-0000 20-21-308-010-0000 20-21-308-010-0000 20-21-308-010-0000 20-21-308-010-0000 20-21-308-010-0000 20-21-218-010-0000 20-21-218-010-0000 20-21-218-010-0000 20-21-308-010-0000 20-21-308-010-0000 20-21-308-010-0000 20-21-308-010-0000 20-21-308-010-0000 20-21-308-010-0000 20-21-308-010-0000 20-21-308-010-0000 20-21-308-010-0000 20-21-304-042-0000 20-21-40-0-304-0000 | 6600 S PARNELL AVE 411 W 66TH ST 7439 S STEWART AVE 7400 S STEWART AVE 7400 S STEWART AVE 7501 S STEWART AVE 7604 S LOWE AVE 7515 PERRY AVE 7575 S LOWE AVE 7575 S LOWE AVE 6808 S EMERALD AVE 1413 W 69TH ST 6934 S RACINE AUE 6839 S LINION AVE 6635 S STEWART AVE 6705 S STEWART AVE 6707 S STEWART AVE 6707 S STEWART AVE 6707 S STEWART AVE 6716 S NORMAL BLVD 7040 S PRINCETON AVE | Owned by City | | PD 336 RT-4 RT-4 RT-4 B3-2 RS-3 RS-3 RS-3 RS-3 RT-4 RT-4 RT-4 RT-4 RT-4 RT-4 RT-4 RT-4 | 6 ENGLEWOOD 6 ENGLEWOOD 6 GREATER GRAND CROSSING 6 GREATER GRAND CROSSING 6 GREATER GRAND CROSSING 6 GREATER GRAND CROSSING 6 AUBURN GRESHAM 6 AUBURN GRESHAM 6 GREATER GRAND CROSSING 6 AUBURN GRESHAM 6 ENGLEWOOD 6 WEST ENGLEWOOD 6 GREATER GRAND CROSSING 6 ENGLEWOOD 6 GREATER GRAND CROSSING | Partially Verified Partially Verified Verified Unverified | |
| 20-21-129-024-0000 20-20-423-016-0000 20-28-213-018-0000 20-28-125-016-0000 20-28-125-016-0000 20-28-309-029-0000 20-28-324-012-0000 20-28-314-012-0000 20-28-317-015-0000 20-21-306-0022-0000 20-21-306-0022-0000 20-21-308-006-0000 20-21-308-010-0000 20-21-308-010-0000 20-21-308-006-0000 20-21-308-006-0000 20-21-308-006-0000 20-21-308-006-0000 20-21-318-010-0000 20-21-318-010-0000 20-21-318-010-0000 20-21-318-010-0000 20-21-304-0042-0000 20-21-304-042-0000 20-21-342-0034-0000 20-21-414-034-0000 | 6600 S PARNELL AVE 411 W 66TH ST 6951 S GREEN ST 7439 S STEWART AVE 7400 S STEWART AVE 7400 S STEWART AVE 7600 S LOWE AVE 7835 S LOWE AVE 7835 S LOWE AVE 7835 S LOWE AVE 7835 S LOWE AVE 6808 S EMERALD AVE 1413 W 69TH ST 6934 S RACINE AVE 6723 S UNION AVE 6839 S UNION AVE 7033 S ADA ST 6748 S SANGAMON ST 6615 S STEWART AVE 7052 S STEWART AVE 6707 S STEWART AVE 6725 S PERRY AVE 6726 S NORMAL BLVD 7040 S PRINCETON AVE 6842 S GREEN ST | Owned by City | | PD 336 RT-4 RT-4 RT-4 RT-4 RT-6 B3-2 RS-3 RS-3 RS-3 RT-4 RT-4 RS-3 RT-4 RT-4 RS-3 RT-4 RT-4 RT-4 RT-4 RT-4 RT-4 RT-4 RT-4 | 6 ENGLEWOOD 6 ENGLEWOOD 6 GREATER GRAND CROSSING 6 GREATER GRAND CROSSING 6 GREATER GRAND CROSSING 6 GREATER GRAND CROSSING 6 AUBURN GRESHAM 6 AUBURN GRESHAM 6 GREATER GRAND CROSSING 6 AUBURN GRESHAM 6 ENGLEWOOD 6 WEST ENGLEWOOD 6 WEST ENGLEWOOD 6 GREATER GRAND CROSSING 6 ENGLEWOOD 6 GREATER GRAND CROSSING 6 GREATER GRAND CROSSING 6 GREATER GRAND CROSSING | Partially Verified Partially Verified Verified Unverified | |
| 20-21-129-024-0000 20-20-423-016-0000 20-28-213-018-0000 20-28-125-016-0000 20-28-200-001-0000 20-28-200-001-0000 20-28-324-012-0000 20-28-334-012-0000 20-28-319-015-0000 20-21-306-0022-0000 20-21-308-010-0000 20-21-308-010-0000 20-21-308-010-0000 20-21-328-036-0000 20-21-328-036-0000 20-21-328-036-0000 20-21-328-036-0000 20-21-328-036-0000 20-21-3400-0000 20-21-3400-0000 20-21-3400-0000 20-21-3400-0000 20-21-3400-0000 20-21-3400-0000 20-21-3400-0000 20-21-3400-0000 20-21-3400-0000 20-21-3400-0000 20-21-3400-0000 20-21-3400-0000 20-21-3400-0000 20-21-3400-0000 20-21-3400-0000 20-21-307-005-0000 | 6600 S PARNELL AVE 411 W 66TH ST 7439 S STEWART AVE 7400 S STEWART AVE 7400 S STEWART AVE 7610 S STEWART AVE 7615 S PERRY AVE 7757 S LOWE AVE 7757 S LOWE AVE 6800 S EMERALD AVE 1413 W 69TH ST 6934 S RACINE AVE 6723 S UNION AVE 6733 S UNION AVE 7033 S ADA ST 6748 S SANGAMON ST 6615 S STEWART AVE 7052 S STEWART AVE 6707 S STEWART AVE 6707 S STEWART AVE 6716 S NORMAL BLVD 7040 S PRINCETON AVE 6842 S GREEN ST 68409 S EMERALD AVE | Owned by City | | PD 336 RT-4 RT-4 RT-4 RT-4 RT-5 RS-3 RS-3 RS-3 RS-3 RS-3 RS-3 RT-4 RT-4 RT-4 RT-4 RT-4 RT-4 RT-4 RT-4 | 6 ENGLEWOOD 6 ENGLEWOOD 6 GREATER GRAND CROSSING 6 GREATER GRAND CROSSING 6 GREATER GRAND CROSSING 6 GREATER GRAND CROSSING 6 AUBURN GRESHAM 6 AUBURN GRESHAM 6 GREATER GRAND CROSSING 6 AUBURN GRESHAM 6 ENGLEWOOD 6 WEST ENGLEWOOD 6 GREATER GRAND CROSSING 6 ENGLEWOOD 6 ENGLEWOOD 6 GREATER GRAND CROSSING 6 ENGLEWOOD | Partially Verified Partially Verified Verified Unverified | |
| 20-21-129-024-0000 20-20-423-016-0000 20-28-213-018-0000 20-28-125-016-0000 20-28-125-016-0000 20-28-309-029-0000 20-28-324-012-0000 20-28-314-012-0000 20-28-317-015-0000 20-21-306-0022-0000 20-21-306-0022-0000 20-21-308-006-0000 20-21-308-010-0000 20-21-308-010-0000 20-21-308-006-0000 20-21-308-006-0000 20-21-308-006-0000 20-21-308-006-0000 20-21-318-010-0000 20-21-318-010-0000 20-21-318-010-0000 20-21-318-010-0000 20-21-304-0042-0000 20-21-304-042-0000 20-21-342-0034-0000 20-21-414-034-0000 | 6600 S PARNELL AVE 411 W 66TH ST 6951 S GREEN ST 7439 S STEWART AVE 7400 S STEWART AVE 7400 S STEWART AVE 7600 S LOWE AVE 7835 S LOWE AVE 7835 S LOWE AVE 7835 S LOWE AVE 7835 S LOWE AVE 6808 S EMERALD AVE 1413 W 69TH ST 6934 S RACINE AVE 6723 S UNION AVE 6839 S UNION AVE 7033 S ADA ST 6748 S SANGAMON ST 6615 S STEWART AVE 7052 S STEWART AVE 6707 S STEWART AVE 6725 S PERRY AVE 6726 S NORMAL BLVD 7040 S PRINCETON AVE 6842 S GREEN ST | Owned by City | | PD 336 RT-4 RT-4 RT-4 RT-4 RT-6 B3-2 RS-3 RS-3 RS-3 RT-4 RT-4 RS-3 RT-4 RT-4 RS-3 RT-4 RT-4 RT-4 RT-4 RT-4 RT-4 RT-4 RT-4 | 6 ENGLEWOOD 6 ENGLEWOOD 6 GREATER GRAND CROSSING 6 GREATER GRAND CROSSING 6 GREATER GRAND CROSSING 6 GREATER GRAND CROSSING 6 AUBURN GRESHAM 6 AUBURN GRESHAM 6 GREATER GRAND CROSSING 6 AUBURN GRESHAM 6 ENGLEWOOD 6 WEST ENGLEWOOD 6 WEST ENGLEWOOD 6 GREATER GRAND CROSSING 6 ENGLEWOOD 6 GREATER GRAND CROSSING 6 GREATER GRAND CROSSING 6 GREATER GRAND CROSSING | Partially Verified Partially Verified Verified Unverified | |
| 20-21-129-024-0000 20-20-423-016-0000 20-28-213-016-0000 20-28-2125-016-0000 20-28-200-001-0000 20-28-200-001-0000 20-28-206-018-0000 20-28-206-018-0000 20-28-206-018-0000 20-21-306-022-0000 20-21-306-022-0000 20-21-308-010-0000 20-21-308-010-0000 20-21-308-010-0000 20-21-308-010-0000 20-21-308-010-0000 20-21-308-010-0000 20-21-308-010-0000 20-21-218-010-0000 20-21-218-010-0000 20-21-308-010-0000 20-21-308-010-0000 20-21-308-010-0000 20-21-308-010-0000 20-21-308-010-0000 20-21-308-010-0000 20-21-308-010-0000 20-21-308-010-0000 20-21-308-010-0000 20-21-309-010-0000 20-21-309-010-0000 20-21-309-010-0000 20-21-309-010-0000 20-21-309-010-0000 20-21-309-010-0000 20-21-309-010-0000 20-21-309-00000 20-21-309-0000000000000000000000000000000000 | 6600 S PARNELL AVE 411 W 66TH ST 7439 S STEWART AVE 7400 S STEWART AVE 7400 S STEWART AVE 7601 S LOWE AVE 7835 S LOWE AVE 7835 S LOWE AVE 7151 S PERRY AVE 7757 S LOWE AVE 6808 S EMERALD AVE 1413 W 69TH ST 6934 S RACINE AVE 6723 S UNION AVE 6839 S UNION AVE 6839 S UNION AVE 7033 S ADA ST 6748 S SANGAMON ST 6615 S STEWART AVE 6707 S STEWART AVE 6625 S PERRY AVE 6632 S PERRY AVE | Owned by City | | PD 336 RT-4 RT-4 RT-4 B3-2 RS-3 RS-3 RS-3 RS-3 RT-4 RT-4 RT-4 RT-4 RT-4 RT-4 RT-4 RT-4 | 6 ENGLEWOOD 6 ENGLEWOOD 6 ENGLEMOOD 6 GREATER GRAND CROSSING 6 GREATER GRAND CROSSING 6 GREATER GRAND CROSSING 6 GREATER GRAND CROSSING 6 AUBURN GRESHAM 6 GREATER GRAND CROSSING 6 AUBURN GRESHAM 6 ENGLEWOOD 6 WEST ENGLEWOOD 6 GREATER GRAND CROSSING | Partially Verified Partially Verified Verified Unverified | |
| 20-21-129-024-0000 20-20-423-016-0000 20-28-125-016-0000 20-28-125-016-0000 20-28-125-016-0000 20-28-309-029-0000 20-28-324-012-0000 20-28-324-012-0000 20-28-317-015-0000 20-21-306-022-0000 20-21-306-022-0000 20-21-308-001-0000 20-21-308-001-0000 20-21-308-001-0000 20-21-308-0000 20-21-308-0000 20-21-308-0000 20-21-388-0000 20-21-388-0000 20-21-388-0000 20-21-388-0000 20-21-38-0000 20-21-38-0000 20-21-38-0000 20-21-38-0000 20-21-304-0000 20-21-304-0000 20-21-304-0000 20-21-307-005-0000 20-21-307-005-0000 20-21-307-005-0000 20-21-307-005-0000 20-21-307-005-0000 20-21-300-0000 20-21-300-0000 20-21-300-0000 20-21-307-005-0000 20-21-300-0000 | 6600 S PARNELL AVE 411 W 66TH ST 6951 S GREEN ST 7439 S STEWART AVE 7400 S STEWART AVE 7400 S STEWART AVE 7600 S LOWE AVE 7835 S LOWE AVE 6808 S EMERALD AVE 1413 W 69TH ST 6934 S RACINE AVE 6839 S UNION AVE 6839 S UNION AVE 6839 S UNION AVE 7033 S ADA ST 6748 S SANGAMON ST 6615 S STEWART AVE 7052 S STEWART AVE 6707 S STEWART AVE 6707 S STEWART AVE 6716 S NORMAL BLVD 7040 S PRINCETON AVE 6842 S GREEN ST 6809 S EMERALD AVE 6625 S PERRY AVE 6716 S NORMAL BLVD 7040 S PRINCETON AVE 6842 S GREEN ST 6809 S EMERALD AVE 6605 E S TST ST 7125 S HALSTED ST | Owned by City | | PD 336 RT-4 RT-4 RT-4 RT-6 RT-9 RT-9 RT-9 RT-9 RT-9 RT-9 RT-9 RT-9 | 6 ENGLEWOOD 6 ENGLEWOOD 6 GREATER GRAND CROSSING 6 GREATER GRAND CROSSING 6 GREATER GRAND CROSSING 6 GREATER GRAND CROSSING 6 AUBURN GRESHAM 6 AUBURN GRESHAM 6 GREATER GRAND CROSSING 6 AUBURN GRESHAM 6 ENGLEWOOD 6 WEST ENGLEWOOD 6 WEST ENGLEWOOD 6 GREATER GRAND CROSSING 6 ENGLEWOOD | Partially Verified Partially Verified Verified Unverified | |
| 20-21-129-024-0000 20-20-423-016-0000 20-28-213-018-0000 20-28-125-016-0000 20-28-200-001-0000 20-28-200-001-0000 20-28-324-012-0000 20-28-324-012-0000 20-28-319-015-0000 20-21-306-0022-0000 20-21-308-010-0000 20-21-308-010-0000 20-21-308-010-0000 20-21-328-036-0000 20-21-328-036-0000 20-21-328-036-0000 20-21-328-036-0000 20-21-328-036-0000 20-21-328-036-0000 20-21-328-036-0000 20-21-328-036-0000 20-21-328-036-0000 20-21-328-036-0000 20-21-328-036-0000 20-21-318-0000 20-21-318-00000 20-21-318-00000 20-21-318-00000 20-21-318-00000 20-21-318-00000 20-21-318-000000 20-21-318-00000000 20-21-308-0000000000000000000000000000000000 | 6600 S PARNELL AVE 411 W 66TH ST 7439 S STEWART AVE 7400 S STEWART AVE 7400 S STEWART AVE 7610 S S LOWE AVE 7835 S LOWE AVE 7835 S LOWE AVE 7835 S LOWE AVE 7757 S LOWE AVE 6808 S EMERALD AVE 1413 W 69TH ST 6934 S RACINE AVE 6723 S UNION AVE 6733 S UNION AVE 6733 S UNION AVE 6733 S ADA ST 6748 S SANGAMON ST 6615 S STEWART AVE 7052 S STEWART AVE 6707 S STEWART AVE 6716 S NORMAL BLVD 7040 S PRINCETON AVE 6842 S GREEN ST 6809 S EMERALD AVE 605 E 75TH ST 7125 S HALSTED ST 7125 S HALSTED ST 7152 S LOWE AVE | Owned by City | | PD 336 RT-4 RT-4 RT-4 RT-4 RT-5 RS-3 RS-3 RS-3 RS-3 RS-3 RT-4 RT-4 RT-4 RT-4 RT-4 RT-4 RT-4 RT-4 | 6 ENGLEWOOD 6 ENGLEWOOD 6 GREATER GRAND CROSSING 6 GREATER GRAND CROSSING 6 GREATER GRAND CROSSING 6 GREATER GRAND CROSSING 6 AUBURN GRESHAM 6 AUBURN GRESHAM 6 GREATER GRAND CROSSING 6 AUBURN GRESHAM 6 ENGLEWOOD 6 WEST ENGLEWOOD 6 GREATER GRAND CROSSING 6 ENGLEWOOD | Partially Verified Partially Verified Verified Unverified | |
| 20-21-129-024-0000 20-20-423-016-0000 20-28-213-016-0000 20-28-125-016-0000 20-28-200-001-0000 20-28-200-001-0000 20-28-206-018-0000 20-28-206-018-0000 20-28-206-018-0000 20-21-306-022-0000 20-20-319-006-0000 20-21-308-010-0000 20-21-308-010-0000 20-21-308-010-0000 20-21-308-010-0000 20-21-308-010-0000 20-21-308-010-0000 20-21-218-010-0000 20-21-218-010-0000 20-21-218-010-0000 20-21-218-010-0000 20-21-218-010-0000 20-21-218-010-0000 20-21-308-010-0000 20-21-308-010-0000 20-21-308-010-0000 20-21-308-010-0000 20-21-308-010-0000 20-21-308-010-0000 20-21-308-010-0000 20-21-308-010-0000 20-28-100-0000000 20-28-100-00000000 20-28-100-000000000000000000000000000000 | 6600 S PARNELL AVE 411 W 66TH ST 7439 S STEWART AVE 7400 S STEWART AVE 7400 S STEWART AVE 7601 S STEWART AVE 7603 S LOWE AVE 7515 S PERRY AVE 7575 S LOWE AVE 6808 S EMERALD AVE 1413 W 69TH ST 6934 S RACINE AVE 6723 S UNION AVE 6839 S UNION AVE 7633 S ADA ST 6615 S STEWART AVE 7625 S STEWART AVE 7625 S STEWART AVE 6707 S STEWART AVE 6625 S PERRY AVE 6716 S NORMAL BLVD 7040 S PRINCETON AVE 6842 S GREEN ST 6809 S EMERALD AVE 6605 S TSTEWART AVE 6715 S STEWART AVE 6716 S NORMAL BLVD 7040 S PRINCETON AVE 6842 S GREEN ST 6809 S EMERALD AVE 6715 S HALSTED ST 7125 S HALSTED ST 7125 S LOWE AVE 7100 S STEWART AVE | Owned by City | | PD 336 RT-4 RT-4 RT-4 RT-4 RT-7 RT-9 RS-3 RS-3 RS-3 RS-3 RS-3 RT-4 RT-4 RT-4 RT-4 RT-4 RT-4 RT-4 RT-4 | 6 ENGLEWOOD 6 ENGLEWOOD 6 ENGLEMOOD 6 GREATER GRAND CROSSING 6 GREATER GRAND CROSSING 6 GREATER GRAND CROSSING 6 GREATER GRAND CROSSING 6 AUBURN GRESHAM 6 AUBURN GRESHAM 6 GREATER GRAND CROSSING 6 AUBURN GRESHAM 6 ENGLEWOOD 6 WEST ENGLEWOOD 6 GREATER GRAND CROSSING 6 ENGLEWOOD 6 ENGLEWOOD 6 ENGLEWOOD 6 ENGLEWOOD | Partially Verified Partially Verified Verified Unverified | 1/12/2017 |
| 20-21-129-024-0000 20-20-423-016-0000 20-28-213-016-0000 20-28-125-016-0000 20-28-200-001-0000 20-28-200-001-0000 20-28-206-018-0000 20-28-206-018-0000 20-28-306-018-0000 20-21-306-022-0000 20-20-319-006-0000 20-21-308-010-0000 20-21-308-010-0000 20-21-308-010-0000 20-21-308-010-0000 20-21-308-010-0000 20-21-308-010-0000 20-21-2140-0000 20-21-2140-0000 20-21-2140-0000 20-21-218-010-0000 20-21-218-010-0000 20-21-218-010-0000 20-21-308-010-0000 20-21-308-010-0000 20-21-308-010-0000 20-21-308-010-0000 20-21-308-010-0000 20-21-308-010-0000 20-21-308-010-0000 20-21-308-010-0000 20-21-308-010-0000 20-21-317-018-0000 20-22-31-018-0000 20-21-317-018-0000 20-21-317-018-0000 20-21-317-018-0000 20-22-31-028-0000 20-22-31-028-0000 | 6600 S PARNELL AVE 411 W 66TH ST 7439 S STEWART AVE 7400 S STEWART AVE 7400 S STEWART AVE 7601 S LOWE AVE 7835 S LOWE AVE 7835 S LOWE AVE 7835 S LOWE AVE 7835 S LOWE AVE 7836 S LOWE AVE 6808 S EMERALD AVE 1413 W 69TH ST 6934 S RACINE AVE 6723 S UNION AVE 6839 S UNION AVE 7633 S AND AST 6615 S STEWART AVE 7052 S STEWART AVE 7052 S STEWART AVE 6707 S STEWART AVE 6716 S NORMAL BLVD 7040 S PRINCETON AVE 6842 S GREEN ST 6809 S EMERALD AVE 6809 S EMERALD AVE 6809 S LOWE AVE 7100 S STEWART AVE 7125 S HALSTED ST 7125 S LOWE AVE 7100 S STEWART AVE 6842 S GREEN ST 6809 S EMERALD AVE 6858 S INDIANA AVE 6858 S INDIANA AVE 6658 S INDIANA AVE | Owned by City | | PD 336 RT-4 RT-4 RT-4 RT-4 RT-7 RT-9 RS-3 RS-3 RS-3 RS-3 RS-3 RT-4 RT-4 RT-4 RT-4 RT-4 RT-4 RT-4 RT-4 | 6 ENGLEWOOD 6 ENGLEWOOD 6 ENGLEWOOD 6 GREATER GRAND CROSSING 6 GREATER GRAND CROSSING 6 GREATER GRAND CROSSING 6 GREATER GRAND CROSSING 6 AUBURN GRESHAM 6 AUBURN GRESHAM 6 GREATER GRAND CROSSING 6 AUBURN GRESHAM 6 ENGLEWOOD 6 WEST ENGLEWOOD 6 GREATER GRAND CROSSING 6 ENGLEWOOD 6 ENGLEWOOD 6 ENGLEWOOD 6 ENGLEWOOD 6 ENGLEWOOD 6 GREATER GRAND CROSSING 6 ENGLEWOOD | Partially Verified Partially Verified Verified Unverified | 1/12/2017 |
| 20-21-129-024-0000 20-20-423-016-0000 20-28-125-016-0000 20-28-125-016-0000 20-28-125-016-0000 20-28-309-029-0000 20-28-324-012-0000 20-28-324-012-0000 20-28-317-015-0000 20-21-306-022-0000 20-21-306-022-0000 20-21-308-000-0000 20-21-308-000-0000 20-21-308-0000 20-21-308-0000 20-21-308-0000 20-21-308-0000 20-21-308-0000 20-21-308-0000 20-21-308-0000 20-21-308-0000 20-21-308-0000 20-21-308-0000 20-21-308-0000 20-21-308-0000 20-21-308-0000 20-21-308-0000 20-21-308-0000 20-21-3109-0000 20-21-3109-0000 20-21-317-018-0000 20-21-317-018-0000 20-22-308-032-0000 20-22-308-032-0000 20-22-308-032-0000 20-22-310-20000 20-22-310-20000 20-22-3108-0000 20-22-3108-0000 20-22-3108-0000 20-22-3108-0000 20-22-3108-0000 20-22-3108-0000 20-22-3108-0000 20-22-3108-0000 20-22-3108-0000 20-22-3108-0000 20-22-3108-0000 20-28-210-000-0000 | 6600 S PARNELL AVE 411 W 66TH ST 6951 S GREEN ST 7439 S STEWART AVE 7400 S STEWART AVE 7400 S STEWART AVE 7401 S STEWART AVE 7601 S LOWE AVE 7835 S LOWE AVE 6808 S EMERALD AVE 1413 W 69TH ST 6934 S RACINE AVE 6723 S UNION AVE 6839 S UNION AVE 6839 S UNION AVE 7033 S ADA ST 6748 S SANGAMON ST 6615 S STEWART AVE 7052 S STEWART AVE 6707 S STEWART AVE 6725 S PERRY AVE 6716 S NORMAL BLVD 7040 S PRINCETON AVE 6842 S GREEN ST 6809 S EMERALD AVE 6656 E 75TH ST 7125 S HALSTED ST 7152 S LOWE AVE 7100 S STEWART AVE 544 W 70TH ST 6858 S INDIANA AVE 6630 S HALSTED ST 7221 S PRINCETON AVE | Owned by City | | PD 336 RT-4 RT-4 RT-4 RT-4 RT-6 RT-9 RT-9 RT-9 RT-9 RT-9 RT-9 RT-9 RT-9 | 6 ENGLEWOOD 6 ENGLEWOOD 6 GREATER GRAND CROSSING 6 GREATER GRAND CROSSING 6 GREATER GRAND CROSSING 6 GREATER GRAND CROSSING 6 AUBURN GRESHAM 6 AUBURN GRESHAM 6 GREATER GRAND CROSSING 6 AUBURN GRESHAM 6 ENGLEWOOD 6 WEST ENGLEWOOD 6 WEST ENGLEWOOD 6 GREATER GRAND CROSSING 6 ENGLEWOOD 6 GREATER GRAND CROSSING 6 ENGLEWOOD 6 GREATER GRAND CROSSING 6 ENGLEWOOD 6 ENGLEWOOD 6 ENGLEWOOD 6 GREATER GRAND CROSSING 6 ENGLEWOOD 6 GREATER GRAND CROSSING 6 ENGLEWOOD 6 ENGLEWOOD 6 GREATER GRAND CROSSING | Partially Verified Partially Verified Verified Unverified Verified | 1/12/2017 - 1/13/1906 - 1/19/1999 - 1/19/1999 - 1/19/1999 - 1/19/1999 - 1/19/1999 - 1/19/1999 - 1/19/1999 - 1/19/1999 - 1/19/1999 - 1/19/1999 - 1/19/1999 - 1/19/1999 - 1/19/1999 - 1/19/1999 - 1/19/1999 - 1/19/1999 - 1/19/1999 - 1/19/1999 - 1/19/1999 - 1/19/1999 - 1/19/1999 - 1/19/1999 - 1/19/1999 - 1/19/1999 - 1/19/1999 - 1/19/1999 - 1/19/1999 - 1/19/1999 - 1/19/1999 - 1/19/1999 - 1/19/1999 - 1/19/1999 - 1/19/1999 - 1/19/1999 - 1/19/1999 - 1/19/1999 - 1/19/1999 - 1/19/1999 - 1/19/1999 - 1/19/1999 - 1/19/1999 - 1/19/1999 - 1/19/1999 - 1/19/1999 - 1/19/1999 - 1/19/1999 - 1/19/1999 - 1/19/1999 - 1/19/1999 - 1/19/1999 - 1/19/1999 - 1/19/1999 - 1/19/1999 - 1/19/1999 - 1/19/1999 - 1/19/1999 - 1/19/1999 - 1/19/1999 - 1/19/1999 - 1/19/1999 - 1/19/1999 - 1/19/1999 - 1/19/1999 - 1/19/1999 - 1/19/1999 - 1/19/1999 - 1/19/1999 - 1/19/1999 - 1/19/1999 - 1/19/1999 - 1/19/1999 - 1/19/1999 - 1/19/1999 - 1/19/1999 - 1/19/1999 - 1/19/1999 - 1/19/1999 - 1/19/1999 - 1/19/1999 - 1/19/1999 - 1/19/1999 - 1/19/1999 - 1/19/1999 - 1/19/1999 - 1/19/1999 - 1/19/1999 - 1/19/1999 - 1/19/1999 - 1/19/1999 - 1/19/1999 - 1/19/1999 - 1/19/1999 - 1/19/1999 - 1/19/1999 - 1/19/1999 - 1/19/1999 - 1/19/1999 - 1/19/1999 - 1/19/1999 - 1/19/1999 - 1/19/1999 - 1/19/1999 - 1/19/1999 - 1/19/1999 - 1/19/19/1999 - 1/19/19/1999 - 1/19/19/1999 - 1/19/19/1999 - 1/19/19/1999 - 1/19/19/1999 - 1/19/19/1999 - 1/19/19/1999 - 1/19/19/1999 - 1/19/19/1999 - 1/19/19/1999 - 1/19/19/1999 - 1/19/19/19/19/19/19/19/19/19/19/19/19/19 |
| 20-21-129-024-0000 20-20-423-016-0000 20-28-213-016-0000 20-28-2125-016-0000 20-28-200-001-0000 20-28-200-001-0000 20-28-324-012-0000 20-28-324-012-0000 20-28-319-006-0000 20-21-306-0022-0000 20-21-308-010-0000 20-21-308-010-0000 20-21-308-010-0000 20-21-308-010-0000 20-21-328-036-0000 20-21-328-036-0000 20-21-328-036-0000 20-21-328-036-0000 20-21-328-036-0000 20-21-328-036-0000 20-21-328-036-0000 20-21-328-036-0000 20-21-328-036-0000 20-21-328-036-0000 20-21-328-036-0000 20-21-318-010-0000 20-21-318-010-0000 20-21-318-010-0000 20-21-318-010-0000 20-21-318-010-0000 20-21-318-010-0000 20-28-107-023-0000 20-28-107-023-0000 20-22-318-023-0000 20-22-310-203-0000 20-28-107-023-0000 20-28-107-023-0000 20-28-107-023-0000 20-28-107-023-0000 20-28-107-003-0000 20-28-107-003-0000 20-28-107-003-0000 20-28-107-003-0000 20-28-107-003-0000 20-28-107-007-0000 20-28-107-007-0000 20-28-107-007-0000 | 6600 S PARNELL AVE 411 W 66TH ST 7439 S STEWART AVE 7400 S STEWART AVE 7400 S STEWART AVE 7501 S STEWART AVE 7501 S STEWART AVE 7502 S LOWE AVE 7515 PERRY AVE 7575 S LOWE AVE 7575 S LOWE AVE 6808 S EMERALD AVE 1413 W 69TH ST 6934 S RACINE AVE 6723 S UNION AVE 6839 S UNION AVE 6839 S UNION AVE 7633 S LOWE AVE 6733 S S LOWE AVE 6735 S STEWART AVE 6705 S STEWART AVE 6707 S STEWART AVE 6707 S STEWART AVE 6707 S STEWART AVE 6625 S PERRY AVE 6716 S NORMAL BLVD 7040 S PRINCETON AVE 6842 S GREEN ST 6809 S EMERALD AVE 605 E 75TH ST 7125 S LOWE AVE 7100 S STEWART AVE 6630 S S HALSTED ST 7152 S LOWE AVE 7100 S STEWART AVE 6630 S S HALSTED ST 7152 S LOWE AVE 7100 S STEWART AVE 6630 S S HALSTED ST 71221 S PRINCETON AVE 6630 S INDIANA AVE 6630 S HALSTED ST 7221 S PRINCETON AVE | Owned by City | | PD 336 RT-4 RT-4 RT-4 RT-4 RT-7 RT-9 RT-9 RT-9 RT-9 RT-9 RT-9 RT-9 RT-9 | 6 ENGLEWOOD 6 ENGLEWOOD 6 GREATER GRAND CROSSING 6 GREATER GRAND CROSSING 6 GREATER GRAND CROSSING 6 GREATER GRAND CROSSING 6 AUBURN GRESHAM 6 AUBURN GRESHAM 6 GREATER GRAND CROSSING 6 AUBURN GRESHAM 6 ENGLEWOOD 6 WEST ENGLEWOOD 6 GREATER GRAND CROSSING 6 ENGLEWOOD 6 GREATER GRAND CROSSING 6 ENGLEWOOD 6 ENGLEWOOD 6 GREATER GRAND CROSSING 6 ENGLEWOOD 6 GREATER GRAND CROSSING 6 ENGLEWOOD 6 GREATER GRAND CROSSING 6 ENGLEWOOD 6 GREATER GRAND CROSSING 6 GREATER GRAND CROSSING 6 GREATER GRAND CROSSING 6 GREATER GRAND CROSSING | Partially Verified Partially Verified Verified Unverified | 1/12/2017 - 1/12/2017 - 1/12/2017 - 3/19/1991 - 11/15/2011 - 1/3/1906 - 1/19/1999 - 1/19/1999 - 9/24/1963 - |
| 20-21-129-024-0000 20-20-423-016-0000 20-28-213-013-0000 20-28-125-016-0000 20-28-200-001-0000 20-28-309-029-0000 20-28-324-012-0000 20-28-324-012-0000 20-28-317-015-0000 20-21-306-0022-0000 20-21-306-0022-0000 20-21-308-006-0000 20-21-308-006-0000 20-21-308-006-0000 20-21-308-006-0000 20-21-308-006-0000 20-21-328-010-0000 20-21-328-010-0000 20-21-328-010-0000 20-21-328-0000 20-21-328-0000 20-21-304-0001 20-21-304-0000 20-21-304-0000 20-21-304-0000 20-21-307-005-0000 20-21-307-005-0000 20-21-317-018-0000 20-21-317-018-0000 20-21-317-018-0000 20-28-107-023-0000 20-28-107-023-0000 20-28-210-003-0000 20-28-210-0000 20-28-210-0000 20-28-210-0000 20-28-210-0000 20-28-210-0000 20-28-210-0000 20-28-210-0000 20-28-210-0000 20-28-210-0000 20-28-210-0000 20-28-210-00000 20-28-210-00000 20-28-210-0000000 20-28-210-000000000000000000000000000000 | 6600 S PARNELL AVE 411 W 66TH ST 7439 S STEWART AVE 7400 S STEWART AVE 7400 S STEWART AVE 7401 S STEWART AVE 7640 S LOWE AVE 7535 S LOWE AVE 7535 S LOWE AVE 7535 S LOWE AVE 7535 S LOWE AVE 6808 S EMERALD AVE 1413 W 69TH ST 6934 S RACINE AVE 6723 S UNION AVE 6839 S UNION AVE 7633 S SANGAMON ST 6615 S STEWART AVE 7052 S STEWART AVE 7052 S STEWART AVE 6707 S STEWART AVE 6625 S PERRY AVE 6716 S NORMAL BLUD 7040 S PRINCETON AVE 6842 S GREEN ST 6809 S EMERALD AVE 6842 S GREEN ST 7125 S LOWE AVE 7100 S STEWART AVE 544 W 70TH ST 6858 S INDIANA AVE 6630 S HALSTED ST 7221 S PRINCETON AVE 6690S S PERRY AVE 527 W 66TH ST | Owned by City | | PD 336 RT-4 RT-4 RT-4 RT-4 RT-6 RT-9 RT-9 RT-9 RT-9 RT-9 RT-9 RT-9 RT-9 | 6 ENGLEWOOD 6 ENGLEWOOD 6 ENGLEWOOD 6 GREATER GRAND CROSSING 6 GREATER GRAND CROSSING 6 GREATER GRAND CROSSING 6 GREATER GRAND CROSSING 6 AUBURN GRESHAM 6 AUBURN GRESHAM 6 ENGLEWOOD 6 WEST ENGLEWOOD 6 WEST ENGLEWOOD 6 WEST ENGLEWOOD 6 GREATER GRAND CROSSING | Partially Verified Partially Verified Verified Unverified Verified | 1/12/2017 |
| 20-21-129-024-0000 20-20-423-016-0000 20-28-125-016-0000 20-28-125-016-0000 20-28-200-001-0000 20-28-320-001-0000 20-28-324-012-0000 20-28-324-012-0000 20-28-317-015-0000 20-21-306-0022-0000 20-21-306-0022-0000 20-21-308-001-0000 20-21-308-001-0000 20-21-308-006-0000 20-21-308-006-0000 20-21-308-006-0000 20-21-308-006-0000 20-21-308-006-0000 20-21-308-006-0000 20-21-308-006-0000 20-21-328-010-0000 20-21-328-010-0000 20-21-304-001-0000 20-21-304-001-0000 20-21-304-001-0000 20-21-304-0000 20-21-3104-0000 20-21-3107-005-0000 20-28-102-034-0000 20-28-107-023-0000 20-28-1107-023-0000 20-28-1107-023-0000 20-28-110-007-0000 20-28-110-007-0000 20-28-110-007-0000 20-28-110-007-0000 20-28-110-007-0000 20-28-110-007-0000 20-28-110-007-0000 20-28-110-007-0000 20-28-110-007-0000 20-28-110-007-0000 20-28-110-007-0000 20-28-110-007-0000 20-28-110-007-0000 20-28-211-007-0000 20-28-211-007-0000 20-28-211-007-0000 20-28-211-007-0000 | 6600 S PARNELL AVE 411 W 66TH ST 6951 S GREEN ST 7439 S STEWART AVE 7400 S STEWART AVE 7400 S STEWART AVE 7401 S STEWART AVE 7601 S LOWE AVE 7835 S LOWE AVE 6808 S EMERALD AVE 1413 W 69TH ST 6934 S RACINE AVE 6723 S UNION AVE 6839 S UNION AVE 6839 S UNION AVE 7033 S ADA ST 6748 S SANGAMON ST 6615 S STEWART AVE 7052 S STEWART AVE 6725 S PERRY AVE 6716 S NORMAL BLVD 7040 S PRINCETON AVE 6842 S GREEN ST 6809 S EMERALD AVE 6605 E 75TH ST 7125 S HALSTED ST 7125 S HALSTED ST 7152 S LOWE AVE 7400 S PERRY AVE 6544 W 70TH ST 6858 S INDIANA AVE 6630 S HALSTED ST 7221 S PRINCETON AVE 6630 S PARST AVE 6630 S HALSTED ST 7221 S PRINCETON AVE 6630 S HALSTED ST 7221 S PRINCETON AVE 6630 S PERRY AVE 6630 S PERRY AVE 6746 S PERRY AVE 6757 S PERRY AVE 6630 S HALSTED ST 7221 S PRINCETON AVE 6630 S PERRY AVE | Owned by City | | PD 336 RT-4 RT-4 RT-4 RT-4 RT-7 RT-8 RS-3 RS-3 RS-3 RS-3 RS-3 RS-4 RT-4 RT-4 RS-3 RS-3 RT-4 RT-4 RT-4 RT-4 RT-4 RT-4 RT-4 RT-4 | 6 ENGLEWOOD 6 ENGLEWOOD 6 GREATER GRAND CROSSING 6 GREATER GRAND CROSSING 6 GREATER GRAND CROSSING 6 GREATER GRAND CROSSING 6 AUBURN GRESHAM 6 AUBURN GRESHAM 6 ENGLEWOOD 6 WEST ENGLEWOOD 6 WEST ENGLEWOOD 6 GREATER GRAND CROSSING 6 ENGLEWOOD 6 GREATER GRAND CROSSING 6 ENGLEWOOD 6 ENGLEWOOD 6 GREATER GRAND CROSSING 6 ENGLEWOOD 6 GREATER GRAND CROSSING 6 ENGLEWOOD 6 GREATER GRAND CROSSING 6 ENGLEWOOD 6 GREATER GRAND CROSSING | Partially Verified Partially Verified Verified Unverified Verified | 1/12/2017 |
| 20-21-129-024-0000 20-20-423-016-0000 20-28-213-016-0000 20-28-125-016-0000 20-28-200-001-0000 20-28-200-001-0000 20-28-324-012-0000 20-28-324-012-0000 20-28-319-015-0000 20-21-306-022-0000 20-21-308-010-0000 20-21-308-010-0000 20-21-308-010-0000 20-21-308-010-0000 20-21-328-036-0000 20-21-328-036-0000 20-21-328-036-0000 20-21-328-036-0000 20-21-400-0010-0000 20-21-400-0010-0000 20-21-400-0010-0000 20-21-400-0010-0000 20-21-410-0000 20-21-319-0010-0000 20-21-318-010-0000 20-21-318-010-0000 20-21-318-010-0000 20-21-318-010-0000 20-21-318-010-0000 20-21-318-010-0000 20-21-318-010-0000 20-21-318-010-0000 20-28-102-034-0000 20-28-102-034-0000 20-28-102-038-0000 20-28-102-038-0000 20-28-110-208-0000 20-28-110-208-0000 20-28-110-208-0000 20-28-110-20000 20-28-11-217-006-0000 20-28-112-0000 20-28-112-0000 20-28-112-0000 20-28-112-0000 | 6600 S PARNELL AVE 411 W 66TH ST 7439 S STEWART AVE 7400 S STEWART AVE 7400 S STEWART AVE 7501 S STEWART AVE 7603 S LOWE AVE 7835 S LOWE AVE 7575 S LOWE AVE 7575 S LOWE AVE 6808 S EMERALD AVE 1413 W 69TH ST 6934 S RACINE AVE 6723 S UNION AVE 6839 S UNION AVE 6839 S UNION AVE 6839 S UNION AVE 6839 S UNION AVE 6733 S S STEWART AVE 6707 S STEWART AVE 6716 S NORMAL BLVD 7040 S PRINCETON AVE 6842 S GREEN ST 6809 S EMERALD AVE 6809 S EMERALD AVE 6755 S HALSTED ST 7125 S LOWE AVE 7100 S STEWART AVE 6630 S S HALSTED ST 7125 S LOWE AVE 7100 S STEWART AVE 6630 S HALSTED ST 7121 S PRINCETON AVE 6638 S INDIANA AVE 6630 S INDIANA AVE 6630 S INDIANA AVE 6630 S INDIANA AVE 6630 S HALSTED ST 7121 S PRINCETON AVE 6630 S INDIANA AVE 6630 S HALSTED ST 7221 S PRINCETON AVE 6630 S HALSTED ST 7221 S PRINCETON AVE 6630 S PRINCETON AVE 6630 S HALSTED ST 7231 S PRINCETON AVE 6630 S PRINCETO | Owned by City | | PD 336 RT-4 RT-4 RT-4 RT-4 RT-7 RT-9 RT-9 RT-9 RT-9 RT-9 RT-9 RT-9 RT-9 | 6 ENGLEWOOD 6 ENGLEWOOD 6 GREATER GRAND CROSSING 6 GREATER GRAND CROSSING 6 GREATER GRAND CROSSING 6 GREATER GRAND CROSSING 6 AUBURN GRESHAM 6 AUBURN GRESHAM 6 GREATER GRAND CROSSING 6 AUBURN GRESHAM 6 ENGLEWOOD 6 WEST ENGLEWOOD 6 GREATER GRAND CROSSING 6 ENGLEWOOD 6 GREATER GRAND CROSSING 6 ENGLEWOOD 6 ENGLEWOOD 6 GREATER GRAND CROSSING 6 ENGLEWOOD 6 ENGLEWOOD 6 GREATER GRAND CROSSING 6 ENGLEWOOD 6 GREATER GRAND CROSSING 6 GREATER GRAND CROSSING 6 ENGLEWOOD 6 GREATER GRAND CROSSING 6 GREATER GRAND CROSSING 6 ENGLEWOOD 6 GREATER GRAND CROSSING 6 ENGLEWOOD | Partially Verified Partially Verified Verified Unverified Verified | 1/12/2017 |
| 20-21-129-024-0000 20-20-423-016-0000 20-28-125-016-0000 20-28-125-016-0000 20-28-200-001-0000 20-28-320-001-0000 20-28-324-012-0000 20-28-324-012-0000 20-28-317-015-0000 20-21-306-0022-0000 20-21-306-0022-0000 20-21-308-001-0000 20-21-308-001-0000 20-21-308-006-0000 20-21-308-006-0000 20-21-308-006-0000 20-21-308-006-0000 20-21-308-006-0000 20-21-308-006-0000 20-21-308-006-0000 20-21-328-010-0000 20-21-328-010-0000 20-21-304-001-0000 20-21-304-001-0000 20-21-304-001-0000 20-21-304-0000 20-21-3104-0000 20-21-3107-005-0000 20-28-102-034-0000 20-28-107-023-0000 20-28-1107-023-0000 20-28-1107-023-0000 20-28-110-007-0000 20-28-110-007-0000 20-28-110-007-0000 20-28-110-007-0000 20-28-110-007-0000 20-28-110-007-0000 20-28-110-007-0000 20-28-110-007-0000 20-28-110-007-0000 20-28-110-007-0000 20-28-110-007-0000 20-28-110-007-0000 20-28-110-007-0000 20-28-211-007-0000 20-28-211-007-0000 20-28-211-007-0000 20-28-211-007-0000 | 6600 S PARNELL AVE 411 W 66TH ST 6951 S GREEN ST 7439 S STEWART AVE 7400 S STEWART AVE 7400 S STEWART AVE 7401 S STEWART AVE 7601 S LOWE AVE 7835 S LOWE AVE 6808 S EMERALD AVE 1413 W 69TH ST 6934 S RACINE AVE 6723 S UNION AVE 6839 S UNION AVE 6839 S UNION AVE 7033 S ADA ST 6748 S SANGAMON ST 6615 S STEWART AVE 7052 S STEWART AVE 6725 S PERRY AVE 6716 S NORMAL BLVD 7040 S PRINCETON AVE 6842 S GREEN ST 6809 S EMERALD AVE 6605 E 75TH ST 7125 S HALSTED ST 7125 S HALSTED ST 7152 S LOWE AVE 7400 S PERRY AVE 6544 W 70TH ST 6858 S INDIANA AVE 6630 S HALSTED ST 7221 S PRINCETON AVE 6630 S PARST AVE 6630 S HALSTED ST 7221 S PRINCETON AVE 6630 S HALSTED ST 7221 S PRINCETON AVE 6630 S PERRY AVE 6630 S PERRY AVE 6746 S PERRY AVE 6757 S PERRY AVE 6630 S HALSTED ST 7221 S PRINCETON AVE 6630 S PERRY AVE | Owned by City | | PD 336 RT-4 RT-4 RT-4 RT-4 RT-7 RT-8 RS-3 RS-3 RS-3 RS-3 RS-3 RS-4 RT-4 RT-4 RS-3 RS-3 RT-4 RT-4 RT-4 RT-4 RT-4 RT-4 RT-4 RT-4 | 6 ENGLEWOOD 6 ENGLEWOOD 6 GREATER GRAND CROSSING 6 GREATER GRAND CROSSING 6 GREATER GRAND CROSSING 6 GREATER GRAND CROSSING 6 AUBURN GRESHAM 6 AUBURN GRESHAM 6 ENGLEWOOD 6 WEST ENGLEWOOD 6 WEST ENGLEWOOD 6 GREATER GRAND CROSSING 6 ENGLEWOOD 6 GREATER GRAND CROSSING 6 ENGLEWOOD 6 ENGLEWOOD 6 GREATER GRAND CROSSING 6 ENGLEWOOD 6 GREATER GRAND CROSSING 6 ENGLEWOOD 6 GREATER GRAND CROSSING 6 ENGLEWOOD 6 GREATER GRAND CROSSING | Partially Verified Partially Verified Verified Unverified Verified | 1/12/2017 |

| 20-29-209-004-0000 | 7207 S MAY ST | Owned by City | - | RT-4 | 6 ENGLEWOOD | Unverified | - |
|--------------------|--------------------------|---------------|---|------|--------------------------|--------------------|--------------|
| 20-27-205-016-0000 | 7151 S CHAMPLAIN AVE | Owned by City | - | RS-3 | 6 GREATER GRAND CROSSING | Unverified | |
| 20-28-310-014-0000 | 7645 S LOWE AVE | Owned by City | - | RS-3 | 6 AUBURN GRESHAM | Unverified | - |
| 20-28-310-015-0000 | 7647 S LOWE AVE | Owned by City | - | RT-4 | 6 AUBURN GRESHAM | Unverified | _ |
| 20-27-214-013-0000 | 7233 S LANGLEY AVE | Owned by City | _ | RS-3 | 6 GREATER GRAND CROSSING | Verified | 4/1/2008 - |
| 20-28-205-002-0000 | 7155 S VINCENNES AVE | Owned by City | _ | C1-2 | 6 GREATER GRAND CROSSING | Unverified | |
| 20-29-104-018-0000 | 1237 W 71ST ST | | | RS-3 | 6 WEST ENGLEWOOD | Unverified | |
| | | Owned by City | - | | | | - |
| 20-28-317-014-0000 | 7753 S LOWE AVE | Owned by City | - | RT-4 | 6 AUBURN GRESHAM | Unverified | - |
| 20-29-114-049-0000 | 7202 S RACINE AVE | Owned by City | - | B1-1 | 6 WEST ENGLEWOOD | Unverified | - |
| 20-21-319-003-0000 | 6909 S NORMAL BLVD | Owned by City | - | B3-2 | 6 ENGLEWOOD | Unverified | - |
| 20-34-303-039-0000 | 8338 S PRAIRIE AVE | Owned by City | - | RS-2 | 6 CHATHAM | Verified | 7/19/2017 - |
| 20-20-323-025-0000 | 6930 S RACINE AVE | Owned by City | - | B1-1 | 6 WEST ENGLEWOOD | Unverified | - |
| 20-21-310-028-0000 | 6822 S NORMAL BLVD | Owned by City | - | RT-4 | 6 ENGLEWOOD | Unverified | - |
| 20-20-430-027-0000 | 7044 S GREEN ST | Owned by City | _ | RT-4 | 6 ENGLEWOOD | Unverified | - |
| 20-21-218-020-0000 | 102 W MARQUETTE RD | Owned by City | _ | RS-3 | 6 GREATER GRAND CROSSING | Unverified | |
| 20-20-407-042-0000 | 6754 S HALSTED ST | | | B3-2 | 6 ENGLEWOOD | Unverified | |
| | | Owned by City | - | | | | |
| 20-22-315-002-0000 | 6905 S INDIANA AVE | Owned by City | - | B3-1 | 6 GREATER GRAND CROSSING | Unverified | - |
| 20-21-303-012-0000 | 6656 S PARNELL AVE | Owned by City | - | RT-4 | 6 ENGLEWOOD | Unverified | - |
| 20-21-304-012-0000 | 6747 S PARNELL AVE | Owned by City | - | RT-4 | 6 ENGLEWOOD | Unverified | - |
| 20-27-214-031-0000 | 7226 S EVANS AVE | Owned by City | - | RS-3 | 6 GREATER GRAND CROSSING | Unverified | - |
| 20-27-215-038-0000 | 7258 S COTTAGE GROVE AVE | Owned by City | - | C1-2 | 6 GREATER GRAND CROSSING | Unverified | - |
| 20-22-421-011-0000 | 7027 S EBERHART AVE | Owned by City | - | RS-3 | 6 GREATER GRAND CROSSING | Unverified | - |
| 20-21-425-004-0000 | 7009 S VINCENNES AVE | Owned by City | _ | RS-3 | 6 GREATER GRAND CROSSING | Unverified | - |
| 20-28-100-010-0000 | 7127 S HALSTED ST | Owned by City | _ | B1-2 | 6 ENGLEWOOD | Unverified | |
| 20-20-229-040-0000 | 908 W MARQUETTE RD | | | RS-3 | 6 ENGLEWOOD | Unverified | |
| | | Owned by City | - | | | | |
| 20-20-231-031-0000 | 6638 S HALSTED ST | Owned by City | - | B3-2 | 6 ENGLEWOOD | Unverified | - |
| 20-20-228-012-0000 | 6631 S MORGAN ST | Owned by City | - | RS-3 | 6 ENGLEWOOD | Unverified | - |
| 20-20-220-033-0000 | 6520 S SANGAMON ST | Owned by City | - | RS-3 | 6 ENGLEWOOD | Unverified | - |
| 20-20-222-027-0000 | 6512 S GREEN ST | Owned by City | - | RS-3 | 6 ENGLEWOOD | Unverified | - |
| 20-20-221-001-0000 | 6501 S SANGAMON ST | Owned by City | - | RS-3 | 6 ENGLEWOOD | Unverified | |
| 20-20-218-007-0000 | 6515 S ABERDEEN ST | Owned by City | - | RS-3 | 6 ENGLEWOOD | Verified | 6/12/2000 - |
| 20-21-321-001-0000 | 7003 S HALSTED ST | Owned by City | | B1-2 | 6 ENGLEWOOD | Verified | 8/4/1976 - |
| 20-21-321-001-0000 | 529 W 66TH PL | Owned by City | - | RT-4 | 6 ENGLEWOOD | Partially Verified | 8/4/13/0 |
| | | | - | | | | |
| 20-28-109-039-0000 | 7248 S UNION AVE | Owned by City | - | RS-3 | 6 ENGLEWOOD | Verified | 10/10/2007 - |
| 20-28-208-019-0000 | 7200 S HARVARD AVE | Owned by City | - | RT-4 | 6 GREATER GRAND CROSSING | Verified | 5/18/1995 - |
| 20-20-219-029-0000 | 6518 S MORGAN ST | Owned by City | - | RS-3 | 6 ENGLEWOOD | Unverified | - |
| 20-21-321-026-0000 | 7022 S EMERALD AVE | Owned by City | - | RS-3 | 6 ENGLEWOOD | Verified | 3/6/2018 - |
| 20-28-223-015-0000 | 7447 S STEWART AVE | Owned by City | - | B3-2 | 6 GREATER GRAND CROSSING | Unverified | - |
| 20-28-108-022-0000 | 7202 S EMERALD AVE | Owned by City | _ | RS-3 | 6 ENGLEWOOD | Unverified | - |
| 20-28-123-001-0000 | 7401 S PARNELL AVE | Owned by City | _ | RS-3 | 6 ENGLEWOOD | Unverified | |
| | | | | | | Unverified | |
| 20-28-123-006-0000 | 7421 S PARNELL AVE | Owned by City | - | RS-3 | 6 ENGLEWOOD | | - |
| 20-28-123-013-0000 | 7449 S PARNELL AVE | Owned by City | - | RS-3 | 6 ENGLEWOOD | Unverified | - |
| 20-27-205-022-0000 | 7116 S LANGLEY AVE | Owned by City | - | RS-3 | 6 GREATER GRAND CROSSING | Unverified | - |
| 20-28-209-007-0000 | 7225 S HARVARD AVE | Owned by City | - | RM-5 | 6 GREATER GRAND CROSSING | Unverified | - |
| 20-21-319-035-0000 | 6952 S EGGLESTON AVE | Owned by City | - | RT-4 | 6 ENGLEWOOD | Unverified | - |
| 20-21-308-029-0000 | 6850 S LOWE AVE | Owned by City | - | RT-4 | 6 ENGLEWOOD | Unverified | - |
| 20-21-327-004-0000 | 7013 S NORMAL BLVD | Owned by City | - | RT-4 | 6 ENGLEWOOD | Unverified | _ |
| 20-21-327-030-0000 | 7038 S EGGLESTON AVE | Owned by City | _ | RT-4 | 6 ENGLEWOOD | Unverified | _ |
| 20-21-301-029-0000 | 714 W 68TH ST | Owned by City | _ | RT-4 | 6 ENGLEWOOD | Unverified | |
| | | | | | | | |
| 20-20-406-036-0000 | 6736 S GREEN ST | Owned by City | - | RS-3 | 6 ENGLEWOOD | Unverified | - |
| 20-20-413-026-0000 | 6808 S PEORIA ST | Owned by City | - | RS-3 | 6 ENGLEWOOD | Unverified | - |
| 20-21-306-025-0000 | 6814 S EMERALD AVE | Owned by City | - | RT-4 | 6 ENGLEWOOD | Unverified | - |
| 20-21-421-002-0000 | 7029 S PRINCETON AVE | Owned by City | - | RT-4 | 6 GREATER GRAND CROSSING | Unverified | - |
| 20-21-307-026-0000 | 6830 S UNION AVE | Owned by City | - | RT-4 | 6 ENGLEWOOD | Unverified | - |
| 20-21-307-032-0000 | 700 W 69TH ST | Owned by City | - | B3-2 | 6 ENGLEWOOD | Unverified | - |
| 20-20-416-026-0000 | 6930 S MAY ST | Owned by City | _ | RS-3 | 6 ENGLEWOOD | Unverified | - |
| 20-20-416-034-0000 | 6956 S MAY ST | Owned by City | _ | RS-3 | 6 ENGLEWOOD | Unverified | _ |
| 20-21-422-026-0000 | 7050 S WENTWORTH AVE | Owned by City | _ | RT-4 | 6 GREATER GRAND CROSSING | Unverified | |
| 20-20-227-022-0000 | 6610 S MORGAN ST | Owned by City | | RS-3 | 6 ENGLEWOOD | Unverified | |
| | | | | | | | |
| 20-27-231-023-0000 | 7428 S COTTAGE GROVE AVE | Owned by City | - | B3-2 | 6 GREATER GRAND CROSSING | Unverified | - |
| 20-21-424-014-0000 | 7016 S VINCENNES AVE | Owned by City | - | B1-1 | 6 GREATER GRAND CROSSING | Unverified | - |
| 20-27-403-002-0000 | 537 E 75TH ST | Owned by City | - | B1-1 | 6 GREATER GRAND CROSSING | Unverified | - |
| 20-27-427-046-0000 | 544 E 79TH ST | Owned by City | - | B3-2 | 6 GREATER GRAND CROSSING | Unverified | - |
| 20-27-427-018-0000 | 7845 S RHODES AVE | Owned by City | - | RS-2 | 6 GREATER GRAND CROSSING | Verified | 2/1/1995 - |
| 20-21-313-013-0000 | 6937 S HALSTED ST | Owned by City | - | B1-2 | 6 ENGLEWOOD | Unverified | - |
| 20-21-124-028-0000 | 710 W MARQUETTE RD | Owned by City | _ | RT-4 | 6 ENGLEWOOD | Unverified | - |
| 20-21-125-034-0000 | 6636 S LOWE AVE | Owned by City | _ | RT-4 | 6 ENGLEWOOD | Unverified | |
| 20-20-231-029-0000 | 6632 S HALSTED ST | Owned by City | _ | B3-2 | 6 ENGLEWOOD | Unverified | _ |
| | | | - | | | | |
| 20-21-126-032-0000 | 6634 S PARNELL AVE | Owned by City | - | RT-4 | 6 ENGLEWOOD | Unverified | - |
| 20-21-126-030-0000 | 6632 S PARNELL AVE | Owned by City | - | RT-4 | 6 ENGLEWOOD | Unverified | - |
| 20-21-125-005-0000 | 659 W 66TH ST | Owned by City | - | RT-4 | 6 ENGLEWOOD | Unverified | |
| 20-28-105-001-0000 | 7107 S PARNELL AVE | Owned by City | Υ | RT-4 | 6 ENGLEWOOD | Partially Verified | - |
| 20-27-212-001-0000 | 7201 S ST LAWRENCE AVE | Owned by City | - | RS-3 | 6 GREATER GRAND CROSSING | Verified | 10/16/2000 - |
| 20-28-104-012-0000 | 7150 S PARNELL AVE | Owned by City | - | M1-2 | 6 ENGLEWOOD | Verified | 1/28/1999 - |
| 20-20-426-021-0000 | 1033 W 70TH ST | Owned by City | - | RS-3 | 6 ENGLEWOOD | Verified | 7/19/2007 - |
| 20-21-126-027-0000 | 6620 S PARNELL AVE | Owned by City | - | RT-4 | 6 ENGLEWOOD | Partially Verified | |
| 20-28-217-023-0000 | 7336 S PRINCETON AVE | Owned by City | _ | RT-4 | 6 GREATER GRAND CROSSING | Unverified | _ |
| 20-28-301-031-0000 | 7546 S UNION AVE | | - | RS-3 | 6 ENGLEWOOD | Unverified | - |
| | | Owned by City | - | | | | |
| 20-28-110-002-0000 | 7207 S UNION AVE | Owned by City | - | RS-3 | 6 ENGLEWOOD | Unverified | - |
| 20-28-110-018-0000 | 7251 S UNION AVE | Owned by City | - | RS-3 | 6 ENGLEWOOD | Unverified | - |
| 20-28-116-001-0000 | 7303 S LOWE AVE | Owned by City | - | RS-3 | 6 ENGLEWOOD | Unverified | - |
| 20-28-202-004-0000 | 7109 S PRINCETON AVE | Owned by City | - | RT-4 | 6 GREATER GRAND CROSSING | Unverified | - |
| 20-28-308-011-0000 | 7643 S EMERALD AVE | Owned by City | _ | RS-3 | 6 AUBURN GRESHAM | Unverified | - |
| 20-27-205-025-0000 | 7122 S LANGLEY AVE | Owned by City | | RS-3 | 6 GREATER GRAND CROSSING | Unverified | _ |
| 20-27-203-023-0000 | 7141 S LANGLEY AVE | Owned by City | - | RS-3 | 6 GREATER GRAND CROSSING | Unverified | |
| | | | | | | | - |
| 20-27-206-012-0000 | 7153 S LANGLEY AVE | Owned by City | - | RS-3 | 6 GREATER GRAND CROSSING | Unverified | - |
| 20-28-324-011-0000 | 7833 S LOWE AVE | Owned by City | - | RS-3 | 6 AUBURN GRESHAM | Unverified | - |
| 20-27-214-001-0000 | 7201 S LANGLEY AVE | Owned by City | - | RS-3 | 6 GREATER GRAND CROSSING | Unverified | |
| 20-28-206-013-0000 | 7139 S PERRY AVE | Owned by City | - | RS-3 | 6 GREATER GRAND CROSSING | Unverified | - |
| 20-28-210-029-0000 | 7254 S YALE AVE | Owned by City | - | RT-4 | 6 GREATER GRAND CROSSING | Unverified | |
| 20-20-405-002-0000 | 6705 S SANGAMON ST | Owned by City | - | RS-3 | 6 ENGLEWOOD | Unverified | - |
| 20-21-324-031-0000 | 7032 S WALLACE ST | Owned by City | | RS-3 | 6 ENGLEWOOD | Unverified | _ |
| 20-20-319-007-0000 | 1411 W 69TH ST | Owned by City | _ | RS-3 | 6 WEST ENGLEWOOD | Unverified | - |
| 20-21-308-027-0000 | 6848 S LOWE AVE | Owned by City | _ | RT-4 | 6 ENGLEWOOD | Unverified | _ |
| | | | - | B3-2 | | | |
| 20-21-308-028-0000 | 622 W 69TH ST | Owned by City | - | | 6 ENGLEWOOD | Unverified | |
| 20-21-310-031-0000 | 6830 S NORMAL BLVD | Owned by City | - | RT-4 | 6 ENGLEWOOD | Unverified | - |
| 20-21-315-026-0000 | 6902 S LOWE AVE | Owned by City | - | B3-2 | 6 ENGLEWOOD | Unverified | - |
| 20-21-302-016-0000 | 6747 S UNION AVE | Owned by City | - | RT-4 | 6 ENGLEWOOD | Unverified | - |
| 20-20-407-038-0000 | 6742 S HALSTED ST | Owned by City | - | B3-2 | 6 ENGLEWOOD | Unverified | - |
| 20-20-407-039-0000 | 6746 S HALSTED ST | Owned by City | - | B3-2 | 6 ENGLEWOOD | Unverified | |
| 20-20-407-041-0000 | 6752 S HALSTED ST | Owned by City | - | B3-2 | 6 ENGLEWOOD | Unverified | |
| | | | | | | | |
| | | | | | | | |

| 20-20-413-021-0000 | 918 W 69TH ST | Owned by City | - | RS-3 | 6 ENGLEWOOD | Unverified | - |
|------------------------------------------|------------------------------------------------|--------------------------------|---|--------------|------------------------------------------------------|----------------------------------|--------------|
| 20-21-420-030-0000 | 7046 S PRINCETON AVE | Owned by City | - | RT-4 | 6 GREATER GRAND CROSSING | Unverified | - |
| 20-20-415-022-0000 | 6855 S GREEN ST | Owned by City | - | RS-3 | 6 ENGLEWOOD | Unverified | - |
| 20-20-419-002-0000 20-27-215-020-0000 | 1023 W 69TH ST 7208 S COTTAGE GROVE AVE | Owned by City | - | RS-3 M1-2 | 6 ENGLEWOOD 6 GREATER GRAND CROSSING | Unverified Unverified | |
| | | Owned by City | - | | | | |
| 20-27-215-021-0000 20-27-221-039-0000 | 7212 S COTTAGE GROVE AVE 7348 S LANGLEY AVE | Owned by City Owned by City | - | C1-2 RS-3 | 6 GREATER GRAND CROSSING 6 GREATER GRAND CROSSING | Unverified Unverified | |
| 20-27-231-024-0000 | 7430 S COTTAGE GROVE AVE | Owned by City | _ | B3-2 | 6 GREATER GRAND CROSSING | Unverified | |
| 20-21-425-001-0000 | 7001 S VINCENNES AVE | Owned by City | _ | B3-3 | 6 GREATER GRAND CROSSING | Unverified | _ |
| 20-20-227-024-0000 | 6618 S MORGAN ST | Owned by City | | RS-3 | 6 ENGLEWOOD | Unverified | _ |
| 20-20-419-039-0000 | 6934 S MORGAN ST | Owned by City | - | RT-4 | 6 ENGLEWOOD | Unverified | |
| 20-20-430-010-0000 | 7031 S PEORIA ST | Owned by City | - | RT-4 | 6 ENGLEWOOD | Unverified | - |
| 20-29-209-005-0000 | 7209 S MAY ST | Owned by City | - | RT-4 | 6 ENGLEWOOD | Unverified | |
| 20-20-413-022-0000 | 916 W 69TH ST | Owned by City | - | RS-3 | 6 ENGLEWOOD | Unverified | |
| 20-20-231-030-0000 | 6636 S HALSTED ST | Owned by City | - | B3-2 | 6 ENGLEWOOD | Unverified | - |
| 20-20-230-028-0000 | 6626 S GREEN ST | Owned by City | - | RS-3 | 6 ENGLEWOOD | Unverified | - |
| 20-20-230-018-0000 | 6600 S GREEN ST | Owned by City | - | RS-3 | 6 ENGLEWOOD | Unverified | - |
| 20-20-221-021-0000 | 6545 S SANGAMON ST | Owned by City | - | RS-3 | 6 ENGLEWOOD | Unverified | - |
| 20-28-203-023-0000 | 7146 S WENTWORTH AVE | Owned by City | - | RT-4 | 6 GREATER GRAND CROSSING | Partially Verified | 3/24/1972 - |
| 20-21-416-001-0000 | 6903 S PERRY AVE | Owned by City | - | C1-2 | 6 GREATER GRAND CROSSING | Verified | 9/24/1963 - |
| 20-29-206-032-0000 | 7128 S GREEN ST | Owned by City | - | RS-3 | 6 ENGLEWOOD | Verified | 7/31/1992 - |
| 20-21-316-022-0000 | 6922 S WALLACE ST | Owned by City | - | RS-3 | 6 ENGLEWOOD | Partially Verified | 3/19/1960 - |
| 20-21-416-003-0000 20-28-218-007-0000 | 6907 S PERRY AVE 7325 S PRINCETON AVE | Owned by City Owned by City | - | RS-3 RT-4 | 6 GREATER GRAND CROSSING 6 GREATER GRAND CROSSING | Verified Unverified | 10/6/1995 - |
| 20-28-117-012-0000 | 414 W 74TH ST | Owned by City | - | RT-4 | 6 ENGLEWOOD | Unverified | - |
| 20-28-117-012-0000 | 7401 S EGGLESTON AVE | Owned by City | - | RT-4 | 6 GREATER GRAND CROSSING | Unverified | - |
| 20-28-304-005-0000 | 7517 S PARNELL AVE | Owned by City | - | RS-3 | 6 GREATER GRAND CROSSING | Unverified | |
| 20-28-324-010-0000 | 7831 S LOWE AVE | Owned by City | _ | RS-3 | 6 AUBURN GRESHAM | Unverified | |
| 20-27-212-047-0000 | 615 E 72ND ST | Owned by City | _ | RS-3 | 6 GREATER GRAND CROSSING | Unverified | _ |
| 20-28-208-017-0000 | 7255 S STEWART AVE | Owned by City | | RT-4 | 6 GREATER GRAND CROSSING | Unverified | _ |
| 20-28-210-019-0000 | 7210 S YALE AVE | Owned by City | | RT-4 | 6 GREATER GRAND CROSSING | Unverified | _ |
| 20-28-210-025-0000 | 7240 S YALE AVE | Owned by City | - | RT-4 | 6 GREATER GRAND CROSSING | Unverified | |
| 20-28-213-021-0000 | 7240 S PERRY AVE | Owned by City | - | RS-3 | 6 GREATER GRAND CROSSING | Verified | 11/14/1997 - |
| 20-28-213-024-0000 | 7250 S PERRY AVE | Owned by City | - | RS-3 | 6 GREATER GRAND CROSSING | Unverified | |
| 20-20-323-040-0000 | 6908 S RACINE AVE | Owned by City | - | B1-1 | 6 WEST ENGLEWOOD | Unverified | - |
| 20-21-308-014-0000 | 638 W 69TH ST | Owned by City | - | B3-2 | 6 ENGLEWOOD | Unverified | - |
| 20-21-308-021-0000 | 6824 S LOWE AVE | Owned by City | - | RT-4 | 6 ENGLEWOOD | Unverified | |
| 20-21-300-012-0000 | 6729 S HALSTED ST | Owned by City | - | B1-2 | 6 ENGLEWOOD | Unverified | |
| 20-21-302-015-0000 | 6733 S UNION AVE | Owned by City | - | RT-4 | 6 ENGLEWOOD | Unverified | - |
| 20-22-317-020-0000 | 6944 S PRAIRIE AVE | Owned by City | - | RS-3 | 6 GREATER GRAND CROSSING | Unverified | - |
| 20-22-319-002-0000 | 6905 S CALUMET AVE | Owned by City | - | B3-1 | 6 GREATER GRAND CROSSING | Unverified | - |
| 20-20-411-021-0000 | 1027 W 69TH ST | Owned by City | - | RS-3 | 6 ENGLEWOOD | Unverified | - |
| 20-21-302-032-0000 | 6742 S LOWE AVE | Owned by City | - | RT-4 | 6 ENGLEWOOD | Unverified | - |
| 20-21-302-040-0000 | 6735 S UNION AVE | Owned by City | - | RT-4 | 6 ENGLEWOOD | Unverified | - |
| 20-21-308-003-0000 | 6811 S UNION AVE | Owned by City | - | RT-4 | 6 ENGLEWOOD | Unverified | - |
| 20-20-415-026-0000 | 6808 S HALSTED ST | Owned by City | - | B3-2 | 6 ENGLEWOOD | Unverified | - |
| 20-20-418-038-0000 | 6940 S CARPENTER ST | Owned by City | - | RS-3 | 6 ENGLEWOOD | Unverified | - |
| 20-21-425-002-0000 20-21-425-003-0000 | 7003 S VINCENNES AVE 7005 S VINCENNES AVE | Owned by City Owned by City | - | B3-3 RS-3 | 6 GREATER GRAND CROSSING 6 GREATER GRAND CROSSING | Unverified Unverified | |
| 20-21-425-003-0000 | 7026 S ABERDEEN ST | Owned by City | - | RS-3 | 6 ENGLEWOOD | Unverified | |
| 20-20-429-001-0000 | 7001 S SANGAMON ST | Owned by City | | RT-4 | 6 ENGLEWOOD | Unverified | |
| 20-28-104-011-0000 | 7148 S PARNELL AVE | Owned by City | _ | M1-2 | 6 ENGLEWOOD | Unverified | |
| 20-28-107-026-0000 | 7120 S STEWART AVE | Owned by City | _ | RT-4 | 6 ENGLEWOOD | Unverified | _ |
| 20-21-308-012-0000 | 6845 S UNION AVE | Owned by City | _ | RT-4 | 6 ENGLEWOOD | Partially Verified | _ |
| 20-28-210-021-0000 | 7218 S YALE AVE | Owned by City | | RT-4 | 6 GREATER GRAND CROSSING | Partially Verified | _ |
| 20-27-203-045-0000 | 7108 S ST LAWRENCE AVE | Owned by City | - | RS-3 | 6 GREATER GRAND CROSSING | Unverified | |
| 20-21-328-033-0000 | 7042 S EGGLESTON AVE | Owned by City | - | RT-4 | 6 ENGLEWOOD | Partially Verified | - |
| 20-28-106-020-0000 | 7114 S EGGLESTON AVE | Owned by City | - | RT-4 | 6 ENGLEWOOD | Unverified | - |
| 20-21-317-007-0000 | 6918 S PARNELL AVE | Owned by City | - | RT-4 | 6 ENGLEWOOD | Unverified | |
| 20-21-326-015-0000 | 7049 S PARNELL AVE | Owned by City | - | RT-4 | 6 ENGLEWOOD | Partially Verified | - |
| 20-20-429-030-0000 | 916 W 71ST ST | Owned by City | - | RT-4 | 6 ENGLEWOOD | Unverified | - |
| 20-22-301-010-0000 | 6737 S WABASH AVE | Owned by City | - | RS-3 | 6 GREATER GRAND CROSSING | Unverified | - |
| 20-29-109-024-0000 | 1223 W 71ST PL | Owned by City | - | RS-2 | 6 WEST ENGLEWOOD | Unverified | |
| 20-28-311-023-0000 | 548 W 76TH ST | Owned by City | - | RS-3 | 6 GREATER GRAND CROSSING | Partially Verified | - |
| 20-20-320-032-0000 | 6928 S ADA ST | Owned by City | - | RS-3 | 6 WEST ENGLEWOOD | Partially Verified | - |
| 20-21-324-001-0000 | 7007 S LOWE AVE | Owned by City | - | RS-3 | 6 ENGLEWOOD | Partially Verified | - |
| 20-21-310-015-0000 20-20-327-018-0000 | 6835 S PARNELL AVE | Owned by City | - | RT-4 | 6 ENGLEWOOD | Partially Verified | |
| 20-20-327-018-0000 | 7000 S LOOMIS BLVD 6714 S GREEN ST | Owned by City Owned by City | - | RS-3 RS-3 | 6 WEST ENGLEWOOD 6 ENGLEWOOD | Partially Verified Unverified | - |
| 20-20-430-002-0000 | 7007 S PEORIA ST | Owned by City | | RT-4 | 6 ENGLEWOOD | Partially Verified | |
| 20-28-211-025-0000 | 7238 S WENTWORTH AVE | Owned by City | _ | C1-2 | 6 GREATER GRAND CROSSING | Unverified | |
| 20-28-108-027-0000 | 7218 S EMERALD AVE | Owned by City | _ | RS-3 | 6 ENGLEWOOD | Unverified | _ |
| 20-29-208-031-0000 | 7224 S MAY ST | Owned by City | - | RS-3 | 6 ENGLEWOOD | Unverified | - |
| 20-21-424-009-0000 | 7004 S VINCENNES AVE | Owned by City | - | RS-3 | 6 GREATER GRAND CROSSING | Partially Verified | - |
| 20-21-414-025-0000 | 6936 S WENTWORTH AVE | Owned by City | - | C1-2 | 6 GREATER GRAND CROSSING | Partially Verified | - |
| 20-28-218-013-0000 | 7347 S PRINCETON AVE | Owned by City | - | RT-4 | 6 GREATER GRAND CROSSING | Unverified | - |
| 20-21-414-030-0000 | 313 W 70TH ST | Owned by City | - | RT-4 | 6 GREATER GRAND CROSSING | Partially Verified | - |
| 20-22-421-025-0000 | 7004 S RHODES AVE | Owned by City | - | RS-3 | 6 GREATER GRAND CROSSING | Partially Verified | - |
| 20-21-315-042-0000 | 701 W 70TH ST | Owned by City | - | RS-3 | 6 ENGLEWOOD | Partially Verified | - |
| 20-21-423-012-0000 | 7008 S PERRY AVE | Owned by City | - | RS-3 | 6 GREATER GRAND CROSSING | Partially Verified | - |
| 20-28-110-028-0000 | 7226 S LOWE AVE | Owned by City | - | RT-4 | 6 ENGLEWOOD | Unverified | - |
| 20-20-418-016-0000 | 6937 S ABERDEEN ST | Owned by City | - | RS-3 | 6 ENGLEWOOD | Unverified | - |
| 20-20-407-044-0000 | 812 W 68TH ST | Owned by City | - | B3-2 | 6 ENGLEWOOD | Unverified | - |
| 20-28-203-026-0000 | 7109 S YALE AVE | Owned by City | - | RT-4 | 6 GREATER GRAND CROSSING | Unverified | - |
| 20-29-202-027-0000 20-28-200-020-0000 | 7110 S CARPENTER ST 7128 S HARVARD AVE | Owned by City Owned by City | - | RS-3 RT-4 | 6 ENGLEWOOD 6 GREATER GRAND CROSSING | Unverified Partially Verified | - |
| 20-28-208-009-0000 | 7237 S STEWART AVE | Owned by City | - | RT-4 | 6 GREATER GRAND CROSSING | Unverified | |
| 20-21-306-012-0000 | 6837 S HALSTED ST | Owned by City | _ | B1-2 | 6 ENGLEWOOD | Unverified | - |
| 20-21-306-029-0000 | 6834 S EMERALD AVE | Owned by City | - | RT-4 | 6 ENGLEWOOD | Unverified | _ |
| 20-28-203-031-0000 | 7152 S WENTWORTH AVE | Owned by City | - | RT-4 | 6 GREATER GRAND CROSSING | Partially Verified | _ |
| 20-28-202-009-0000 | 7125 S PRINCETON AVE | Owned by City | - | RT-4 | 6 GREATER GRAND CROSSING | Partially Verified | _ |
| 20-21-422-024-0000 | 7030 S WENTWORTH AVE | Owned by City | - | RT-4 | 6 GREATER GRAND CROSSING | Partially Verified | - |
| 20-21-416-008-0000 | 6921 S PERRY AVE | Owned by City | - | RS-3 | 6 GREATER GRAND CROSSING | Unverified | - |
| 20-28-122-005-0000 | 7412 S PARNELL AVE | Owned by City | - | RS-3 | 6 ENGLEWOOD | Partially Verified | - |
| 20-28-105-021-0000 | 7152 S NORMAL BLVD | Owned by City | - | RT-4 | 6 ENGLEWOOD | Partially Verified | - |
| 20-28-102-017-0000 | 7151 S UNION AVE | Owned by City | - | RS-3 | 6 ENGLEWOOD | Unverified | - |
| 20-29-114-048-0000 | 7200 S RACINE AVE | Owned by City | - | B1-1 | 6 WEST ENGLEWOOD | Unverified | - |
| 20-28-107-031-0000 | 7136 S STEWART AVE | Owned by City | - | RT-4 | 6 ENGLEWOOD | Unverified | |
| 20-21-307-031-0000 | 6850 S UNION AVE | Owned by City | - | RT-4 | 6 ENGLEWOOD | Partially Verified | - |
| 20-28-218-006-0000 | 7321 S PRINCETON AVE | Owned by City | - | RT-4 | 6 GREATER GRAND CROSSING | Unverified | - |
| 20-28-211-006-0000 | 7229 S YALE AVE | Owned by City | - | RT-4 | 6 GREATER GRAND CROSSING | Partially Verified | - |
| | | | | | | | |

| 20-20-330-026-0000 20-28-106-028-0000 | | | | | | | |
|----------------------------------------------------------------------------------------------------------------------------------------------------------------------------------------------------------------------------------------------------------------------------------------------------------------------------------------------------------------------------------------------------------------------------------------------------------------------------------------------------------------------------------------------------------------------------------------------------------------------------------------------------------------------------------------------------------------------------------------------------------------------------------------------------------------------------------------------------------------------------------------------------------------------------------------------------------------------------------------------------------|--------------------------------------------------------------------------------------------------------------------------------------------------------------------------------------------------------------------------------------------------------------------------------------------------------------------------------------------------------------------------------------------------------------------------------------------------------------------------------------------------------------------------------------------------------------------------------------------------------------------------------------------------------------------------------------------------------------------------------------------------------------------------------------------------------------------------------------------------------------------------------------------------------------------------------------------------------------------------------------------------------------------------------------------------------------------------------------------------------------------------------------------------------------------------------------------------------------------------------------------------------------------------------------------------------------------------------------------------------------------------------------------------------------------------------------------------------------------------------------------------------------------------------------------------------------------------------------------------------------------------------------------------------------------------------------------------------------------------------------------------------------------------------------------------------------------------------------------------------------------------------------------------------------------------------------------------------------------------------------------------------------------------------------------------------------------------------------------------------------------------------|-------------------------------------------------------------------------------------------------------------------------------------------------------------------------------------------------------------------------------------------------------------------------------------------------------------------------------------------------------------------------------------------------------------------------------------------------------------------------------------------------------------------------------------------------------------------------------------------------------------------------------------------------------------------------------------------------------------------------------------------------------------------------------------------------------------------------------------------------------------------------------------------------------------------------------------------------------------------------------------------------------------------------------------------------|--------------------------------------------------------------------------------------------------------------------------------------------------------------------------------------------------------------------------------------------------------------------------------------------------------------------------------------------------------------------------------------------------------------------------------------------------------------------------------------------------------------------------------------------------------------------------------------------------------------------------------------------------------------------------------------------------------------------------------------------------------------------------------------------------------------------------------------------------------------------------------------------------------------------------------------------------------------------------------------------------------------------------------------------------------------------------------------------------------------------------------------------------------------------------------------------------------------------------------------------------------------------------------------------------------------------------------------------------------------------------------------------------------------------------------------------------------------------------------------------------------------------------------------------------------------------------------------------------------------------------------------------------------------------------------------------------------------------------------------------------------------------------------------------------------------------------------------------------------------|------------------------------------------------------------------------------------------------------------------------------------------------------------------------------------------------------------------------------------------------------------------------------------------------------------------------------------------------------------------------------------------------------------------------------------------------------------------------------------------------------------------------------------------------------------------------------------------------------------------------------------------------------------------------------------------------------------------------------------------------------------------------------------------------------------------------------------------------------------------------------------------------------------------------------------------------------------------------------------------------------------------------------------------------------------------------------------------------------------------------------------------------------------------------------------------------------------------------------------------------------------------------------------------------------------------------------------------------------------------------------------------------------------------------------------------------------------------------------------------------------------------------------------------------------------------------------------------------------------------------------------------------------------------------------------------------------------------------------------------------------------------------------------------------------------------------------------------------------------------------------------------------------------|-------------------------------------------------------------------------------------------------------------------------------------------------------------------------------------------------------------------------------------------------------------------------------------------------------------------------------------------------------------------------------------------------------------------------------------------------------------------------------------------------------------------------------------------------------------------------------------------------------------------------------------------------------------------------------------------------------------------------------------------------------------------------------------------------------|------------------|---|
| 20-28-106-028-0000 | 7006 S ELIZABETH ST | Owned by City - | RS-3 | 6 WEST ENGLEWOOD | Unverified | - | _ |
| | 7140 S EGGLESTON AVE | Owned by City - | RT-4 | 6 ENGLEWOOD | Unverified | - | - |
| 20-29-212-018-0000 | 7243 S MORGAN ST | Owned by City - | RS-3 | 6 ENGLEWOOD | Unverified | - | - |
| 20-29-229-028-0000 | 7423 S GREEN ST | Owned by City - | B1-2 | 6 ENGLEWOOD | Partially Verified | - | - |
| 20-20-227-020-0000 | 6602 S MORGAN ST | Owned by City - | B1-1 | 6 ENGLEWOOD | Unverified | - | - |
| 20-20-320-002-0000 | 1355 W 69TH ST | Owned by City - | RS-3 | 6 WEST ENGLEWOOD | Unverified | - | - |
| 20-28-208-006-0000 | 7227 S STEWART AVE | Owned by City - | RT-4 | 6 GREATER GRAND CROSSING | Unverified | - | - |
| 20-28-302-032-0000 | 7543 S UNION AVE | Owned by City - | RS-3 | 6 ENGLEWOOD | Partially Verified | - | - |
| 20-20-322-037-0000 | 6946 S ELIZABETH ST | Owned by City - | RS-3 | 6 WEST ENGLEWOOD 6 GREATER GRAND CROSSING | Partially Verified | - | - |
| 20-22-300-026-0000 20-20-327-025-0000 | 6734 S WABASH AVE 7018 S LOOMIS BLVD | Owned by City - Owned by City - | RS-3 RS-3 | 6 WEST ENGLEWOOD | Unverified Unverified | - | - |
| 20-21-317-005-0000 | 6910 S PARNELL AVE | Owned by City - | RT-4 | 6 ENGLEWOOD | Unverified | - | - |
| 20-29-215-041-0000 | 7248 S HALSTED ST | Owned by City - | B1-2 | 6 ENGLEWOOD | Unverified | _ | _ |
| 20-21-424-008-0000 | 7002 S VINCENNES AVE | Owned by City - | RS-3 | 6 GREATER GRAND CROSSING | Partially Verified | _ | _ |
| 20-21-421-015-0000 | 7030 S YALE AVE | Owned by City - | RT-4 | 6 GREATER GRAND CROSSING | Unverified | - | - |
| 20-21-306-010-0000 | 6833 S HALSTED ST | Owned by City - | B1-2 | 6 ENGLEWOOD | Unverified | - | - |
| 20-21-310-044-0000 | 6847 S PARNELL AVE | Owned by City - | RT-4 | 6 ENGLEWOOD | Unverified | - | - |
| 20-21-326-020-0000 | 7008 S NORMAL BLVD | Owned by City - | RT-4 | 6 ENGLEWOOD | Unverified | - | - |
| 20-20-415-029-0000 | 6816 S HALSTED ST | Owned by City - | B3-2 | 6 ENGLEWOOD | Unverified | - | - |
| 20-20-329-009-0000 | 7025 S ADA ST | Owned by City - | RS-3 | 6 WEST ENGLEWOOD | Partially Verified | - | - |
| 20-21-309-016-1001 | 6850 S PARNELL AVE | Owned by City - | RT-4 | 6 ENGLEWOOD | Unverified | - | - |
| 20-20-430-001-0000 | 7005 S PEORIA ST | Owned by City - | RT-4 | 6 ENGLEWOOD | Partially Verified | - | - |
| 20-20-419-019-0000 | 6931 S CARPENTER ST | Owned by City - | RS-3 RT-4 | 6 ENGLEWOOD 6 GREATER GRAND CROSSING | Unverified | - | - |
| 20-28-223-012-0000 20-28-226-016-0000 | 7437 S STEWART AVE 7402 S WENTWORTH AVE | Owned by City - Owned by City - | RS-3 | 6 GREATER GRAND CROSSING | Partially Verified Partially Verified | - | - |
| 20-21-316-031-0000 | 6944 S WALLACE ST | Owned by City - | RS-3 | 6 ENGLEWOOD | Partially Verified | - | - |
| 20-28-220-053-0000 | 7342 S PERRY AVE | Owned by City - | RS-3 | 6 GREATER GRAND CROSSING | Unverified | - | _ |
| 20-20-219-002-0000 | 6509 S CARPENTER ST | Owned by City - | RS-3 | 6 ENGLEWOOD | Unverified | _ | _ |
| 20-20-431-002-0000 | 7005 S GREEN ST | Owned by City - | RT-4 | 6 ENGLEWOOD | Unverified | - | - |
| 20-21-306-037-0000 | 750 W 69TH ST | Owned by City - | B3-2 | 6 ENGLEWOOD | Partially Verified | - | - |
| 20-20-329-015-0000 | 7039 S ADA ST | Owned by City - | RS-3 | 6 WEST ENGLEWOOD | Unverified | - | - |
| 20-29-202-029-0000 | 7116 S CARPENTER ST | Owned by City - | RS-3 | 6 ENGLEWOOD | Unverified | - | - |
| 20-21-326-036-0000 | 7015 S PARNELL AVE | Owned by City - | RT-4 | 6 ENGLEWOOD | Partially Verified | - | - |
| 20-28-100-013-0000 | 7139 S HALSTED ST | Owned by City - | B1-2 | 6 ENGLEWOOD | Unverified | - | - |
| 20-21-325-007-0000 | 7020 S PARNELL AVE | Owned by City - | RT-4 | 6 ENGLEWOOD | Unverified | - | - |
| 20-28-300-023-0000 | 7524 S EMERALD AVE | Owned by City - | RS-3 | 6 ENGLEWOOD | Unverified | - | - |
| 20-29-215-001-0000 | 7201 S GREEN ST | Owned by City - | RS-3 | 6 ENGLEWOOD | Unverified | - | - |
| 20-28-208-016-0000 | 7253 S STEWART AVE | Owned by City - | RT-4 | 6 GREATER GRAND CROSSING | Unverified | - | - |
| 20-20-429-029-0000 | 918 W 71ST ST | Owned by City - | RT-4 | 6 ENGLEWOOD | Unverified | - | - |
| 20-27-230-013-0000 | 7435 S LANGLEY AVE | Owned by City - Owned by City - | RS-3 | 6 GREATER GRAND CROSSING | Partially Verified Unverified | - | - |
| 20-29-215-037-0000 20-28-105-023-0000 | 7234 S HALSTED ST 7130 S NORMAL BLVD | Owned by City - | B1-2 RT-4 | 6 ENGLEWOOD 6 ENGLEWOOD | Unverified | - | - |
| 20-20-414-036-0000 | 6846 S GREEN ST | Owned by City - | RS-3 | 6 ENGLEWOOD | Unverified | | - |
| 20-27-230-033-0000 | 708 E 75TH ST | Owned by City - | B1-1 | 6 GREATER GRAND CROSSING | Partially Verified | - | _ |
| 20-20-415-028-0000 | 6814 S HALSTED ST | Owned by City - | B3-2 | 6 ENGLEWOOD | Unverified | _ | _ |
| 20-21-420-043-0000 | 327 W 70TH PL | Owned by City - | C2-1 | 6 GREATER GRAND CROSSING | Unverified | - | - |
| 20-21-315-004-0000 | 6905 S UNION AVE | Owned by City - | B3-2 | 6 ENGLEWOOD | Partially Verified | - | - |
| 20-27-414-034-0000 | 7646 S EVANS AVE | Owned by City - | RS-3 | 6 GREATER GRAND CROSSING | Unverified | - | - |
| 20-29-104-022-0000 | 1227 W 71ST ST | Owned by City - | RS-3 | 6 WEST ENGLEWOOD | Partially Verified | - | - |
| 20-21-300-018-0000 | 6745 S HALSTED ST | Owned by City - | B1-2 | 6 ENGLEWOOD | Unverified | - | - |
| 20-21-317-019-0000 | 6858 S PARNELL AVE | Owned by City - | RT-4 | 6 ENGLEWOOD | Partially Verified | - | - |
| 20-29-215-043-0000 | 7252 S HALSTED ST | Owned by City - | B1-2 | 6 ENGLEWOOD | Unverified | - | - |
| 20-21-408-035-0000 | 6848 S LAFAYETTE AVE | Owned by City - | RS-3 | 6 GREATER GRAND CROSSING | Partially Verified | - | - |
| 20-20-322-027-0000 | 6922 S ELIZABETH ST | Owned by City - | RS-3 | 6 WEST ENGLEWOOD | Unverified | - | - |
| 20-29-215-038-0000 | 7242 S HALSTED ST | Owned by City - | B1-2 | 6 ENGLEWOOD | Unverified | - | - |
| 20-21-316-001-0000 20-21-420-044-0000 | 615 W 69TH ST 325 W 70TH PL | Owned by City - Owned by City - | B3-2 C2-1 | 6 ENGLEWOOD 6 GREATER GRAND CROSSING | Partially Verified Unverified | - | - |
| 20-20-431-001-0000 | 7003 S GREEN ST | Owned by City - | RT-4 | 6 ENGLEWOOD | Partially Verified | - | - |
| 20-21-306-011-0000 | 6835 S HALSTED ST | Owned by City - | B1-2 | 6 ENGLEWOOD | Unverified | - | _ |
| 20-28-223-016-0000 | 7451 S STEWART AVE | Owned by City - | B3-2 | 6 GREATER GRAND CROSSING | Unverified | _ | _ |
| 20-28-208-001-0000 | 106 W 72ND ST | Owned by City - | RS-3 | 6 GREATER GRAND CROSSING | Partially Verified | - | - |
| 20-28-122-004-0000 | 7408 S PARNELL AVE | Owned by City - | RS-3 | 6 ENGLEWOOD | Unverified | - | - |
| 20-20-323-003-0000 | 1215 W 69TH ST | Owned by City - | RS-3 | 6 WEST ENGLEWOOD | Unverified | - | - |
| 20-20-417-033-0000 | 6928 S ABERDEEN ST | Owned by City - | RS-3 | 6 ENGLEWOOD | Description of the state of | | |
| 20-20-330-035-0000 | 7030 S ELIZABETH ST | | | | Partially Verified | - | - |
| | | Owned by City - | RS-3 | 6 WEST ENGLEWOOD | Unverified | - - | - |
| 20-21-415-019-0000 | 117 W 69TH ST | Owned by City - | C1-2 | 6 WEST ENGLEWOOD 6 GREATER GRAND CROSSING | Unverified Partially Verified | - - - | - |
| 20-21-328-031-0000 | 7036 S STEWART AVE | Owned by City - Owned by City - | C1-2 RT-4 | 6 WEST ENGLEWOOD 6 GREATER GRAND CROSSING 6 ENGLEWOOD | Unverified Partially Verified Unverified | - - - | - |
| 20-21-328-031-0000 20-21-319-010-0000 | 7036 S STEWART AVE 6930 S PARNELL AVE | Owned by City - Owned by City - Owned by City - | C1-2 RT-4 RT-4 | 6 WEST ENGLEWOOD 6 GREATER GRAND CROSSING 6 ENGLEWOOD 6 ENGLEWOOD | Unverified Partially Verified Unverified Unverified | - - - - | |
| 20-21-328-031-0000 20-21-319-010-0000 20-21-422-025-0000 | 7036 S STEWART AVE 6930 S PARNELL AVE 7034 S WENTWORTH AVE | Owned by City - Owned by City - Owned by City - Owned by City - | C1-2 RT-4 RT-4 RT-4 | 6 WEST ENGLEWOOD 6 GREATER GRAND CROSSING 6 ENGLEWOOD 6 ENGLEWOOD 6 GREATER GRAND CROSSING | Unverified Partially Verified Unverified Unverified Partially Verified | - | |
| 20-21-328-031-0000 20-21-319-010-0000 20-21-422-025-0000 20-21-315-005-0000 | 7036 S STEWART AVE 6930 S PARNELL AVE 7034 S WENTWORTH AVE 6909 S UNION AVE | Owned by City - | C1-2 RT-4 RT-4 RT-4 RS-3 | 6 WEST ENGLEWOOD 6 GREATER GRAND CROSSING 6 ENGLEWOOD 6 ENGLEWOOD 6 GREATER GRAND CROSSING 6 ENGLEWOOD | Unverified Partially Verified Unverified Unverified Partially Verified Partially Verified | | |
| 20-21-328-031-0000 20-21-319-010-0000 20-21-422-025-0000 20-21-315-005-0000 20-21-302-020-0000 | 7036 S STEWART AVE 6930 S PARNELL AVE 7034 S WENTWORTH AVE 6909 S UNION AVE 627 W 68TH ST | Owned by City - | C1-2 RT-4 RT-4 RT-4 RS-3 RT-4 | 6 WEST ENGLEWOOD 6 GREATER GRAND CROSSING 6 ENGLEWOOD 6 ENGLEWOOD 6 GREATER GRAND CROSSING 6 ENGLEWOOD 6 ENGLEWOOD 6 ENGLEWOOD | Unverified Partially Verified Unverified Unverified Partially Verified Partially Verified Partially Verified | | - |
| 20-21-328-031-0000 20-21-319-010-0000 20-21-422-025-0000 20-21-315-005-0000 20-21-302-020-0000 20-28-105-009-0000 | 7036 S STEWART AVE 6930 S PARNELL AVE 7034 S WENTWORTH AVE 6909 S UNION AVE 627 W 68TH ST 7106 S NORMAL BLVD | Owned by City - | C1-2 RT-4 RT-4 RT-4 RS-3 RT-4 RT-4 | 6 WEST ENGLEWOOD 6 GREATER GRAND CROSSING 6 ENGLEWOOD 6 ENGLEWOOD 6 GREATER GRAND CROSSING 6 ENGLEWOOD 6 ENGLEWOOD 6 ENGLEWOOD 6 ENGLEWOOD 6 ENGLEWOOD | Unverified Partially Verified Unverified Unverified Partially Verified Partially Verified Partially Verified Partially Verified | | |
| 20-21-328-031-0000 20-21-319-010-0000 20-21-422-025-0000 20-21-315-005-0000 20-21-302-020-0000 | 7036 S STEWART AVE 6930 S PARNELL AVE 7034 S WENTWORTH AVE 6909 S UNION AVE 627 W 68TH ST | Owned by City - | C1-2 RT-4 RT-4 RT-4 RS-3 RT-4 | 6 WEST ENGLEWOOD 6 GREATER GRAND CROSSING 6 ENGLEWOOD 6 ENGLEWOOD 6 GREATER GRAND CROSSING 6 ENGLEWOOD 6 ENGLEWOOD 6 ENGLEWOOD | Unverified Partially Verified Unverified Unverified Partially Verified Partially Verified Partially Verified | | - |
| 20-21-328-031-0000 20-21-319-010-0000 20-21-319-010-0000 20-21-315-005-0000 20-21-302-020-0000 20-21-302-000-0000 20-21-321-004-0000 | 7036 S STEWART AVE 6930 S PARNELL AVE 7034 S WENTWORTH AVE 6909 S UNION AVE 627 W 68TH ST 7106 S NORMAL BLVD 7009 S HALSTED ST | Owned by City - | C1-2 RT-4 RT-4 RT-4 RS-3 RT-4 RT-4 B1-2 | 6 WEST ENGLEWOOD 6 GREATER GRAND CROSSING 6 ENGLEWOOD 6 ENGLEWOOD 6 GREATER GRAND CROSSING 6 ENGLEWOOD 6 ENGLEWOOD 6 ENGLEWOOD 6 ENGLEWOOD 6 ENGLEWOOD 6 ENGLEWOOD | Unverified Partially Verified Unverified Unverified Partially Verified Partially Verified Partially Verified Partially Verified Unverified Unverified | | |
| 20-21-328-031-0000 20-21-319-010-0000 20-21-319-010-0000 20-21-315-005-0000 20-21-302-020-0000 20-28-105-009-0000 20-21-312-004-0000 20-29-211-018-0000 | 7036 S STEWART AVE 6930 S PARNELL AVE 7034 S WENTWORTH AVE 6909 S UNION AVE 627 W 68TH ST 7106 S NORMAL BLVD 7009 S HALSTED ST 7249 S CARPENTER ST | Owned by City - | C1-2 RT-4 RT-4 RT-4 RS-3 RT-4 RT-4 B1-2 RS-3 | 6 WEST ENGLEWOOD 6 GREATER GRAND CROSSING 6 ENGLEWOOD 6 ENGLEWOOD 6 GREATER GRAND CROSSING 6 ENGLEWOOD | Unverified Partially Verified Unverified Unverified Partially Verified Partially Verified Partially Verified Partially Verified Unverified Unverified Unverified | | |
| 20-21-328-031-0000 20-21-319-010-0000 20-21-319-0000 20-21-315-005-0000 20-21-302-020-0000 20-21-302-020-0000 20-21-321-004-0000 20-29-211-018-0000 20-20-227-022-0000 | 7036 S STEWART AVE 6903 S PARNELL AVE 7034 S WENTWORTH AVE 6909 S UNION AVE 627 W 68TH ST 7106 S NORMAL BLVD 7009 S HALSTED ST 7249 S CARPENTER ST 7018 S MORGAN ST | Owned by City | C1-2 RT-4 RT-4 RT-4 RS-3 RT-4 RT-4 B1-2 RS-3 RT-4 | 6 WEST ENGLEWOOD 6 GREATER GRAND CROSSING 6 ENGLEWOOD 6 ENGLEWOOD 6 GREATER GRAND CROSSING 6 ENGLEWOOD | Unverified Partially Verified Unverified Unverified Partially Verified Partially Verified Partially Verified Partially Verified Unverified Unverified Unverified Unverified Unverified | | |
| 20-21-328-031-0000 20-21-319-010-0000 20-21-319-0000 20-21-315-005-0000 20-21-315-005-0000 20-21-302-020-0000 20-21-321-004-0000 20-29-211-018-0000 20-29-211-018-0000 20-29-211-018-0000 20-28-123-019-0000 20-28-123-019-0000 20-28-208-018-0000 20-28-208-018-0000 | 7036 S STEWART AVE 6909 S PARNELL AVE 7034 S WENTWORTH AVE 6909 S UNION AVE 627 W 68TH ST 7106 S NORMAL BLVD 7009 S HALSTED ST 7249 S CARPENTER ST 7018 S MORGAN ST 7412 S NORMAL AVE 7248 S MAY ST 117 W 73RD ST | Owned by City | C1-2 RT-4 RT-4 RT-4 RS-3 RT-4 RT-4 B1-2 RS-3 RT-4 RS-3 RS-3 RS-3 | 6 WEST ENGLEWOOD 6 GREATER GRAND CROSSING 6 ENGLEWOOD 6 ENGLEWOOD 6 GREATER GRAND CROSSING 6 ENGLEWOOD 6 GREATER GRAND CROSSING | Unverified Partially Verified Unverified Unverified Unverified Partially Verified Partially Verified Partially Verified Unverified Unverified Unverified Unverified Unverified Unverified Unverified Partially Verified Partially Verified Partially Verified Partially Verified | | |
| 20-21-328-031-0000 20-21-319-010-0000 20-21-319-010-0000 20-21-315-005-0000 20-21-302-020-0000 20-21-302-009-0000 20-21-321-004-0000 20-29-211-018-0000 20-29-211-018-0000 20-29-208-018-0000 20-29-208-041-0000 20-28-208-018-0000 20-21-421-003-0000 | 7036 S STEWART AVE 6930 S PARNELL AVE 6930 S PARNELL AVE 6909 S UNION AVE 627 W 68TH ST 7106 S NORMAL BLVD 7009 S HALSTED ST 7249 S CARPENTER ST 7018 S MORGAN ST 7412 S NORMAL AVE 7248 S MAY ST 117 W 73RD ST 7027 S PRINCETON AVE | Owned by City | C1-2 RT-4 RT-4 RS-3 RT-4 RT-4 B1-2 RS-3 RT-4 RS-3 RS-3 RS-3 RS-3 | 6 WEST ENGLEWOOD 6 GREATER GRAND CROSSING 6 ENGLEWOOD 6 ENGLEWOOD 6 GREATER GRAND CROSSING 6 ENGLEWOOD 6 GREATER GRAND CROSSING 6 GREATER GRAND CROSSING | Unverified Partially Verified Unverified Unverified Partially Verified Partially Verified Partially Verified Partially Verified Unverified Unverified Unverified Unverified Partially Verified Unverified Partially Verified Unverified Partially Verified Partially Verified Partially Verified | | |
| 20-21-328-031-0000 20-21-319-010-0000 20-21-319-010-0000 20-21-315-005-0000 20-21-302-020-0000 20-28-105-009-0000 20-29-211-018-0000 20-29-211-018-0000 20-29-212-019-0000 20-28-123-019-0000 20-28-123-019-0000 20-28-208-018-0000 20-28-208-018-0000 20-28-217-007-0000 | 7036 S STEWART AVE 6930 S PARNELL AVE 7034 S WENTWORTH AVE 6909 S UNION AVE 627 W 68TH ST 7106 S NORMAL BLVD 7009 S HALSTED ST 7249 S CARPENTER ST 7018 S MORGAN ST 7412 S NORMAL AVE 7248 S MAY ST 117 W 73RD ST 7027 S PRINCETON AVE 7331 S HARVARD AVE | Owned by City | C1-2 RT-4 RT-4 RS-3 RT-4 B1-2 RS-3 RT-4 RS-3 RS-3 RS-3 RS-3 RS-3 RT-4 | 6 WEST ENGLEWOOD 6 GREATER GRAND CROSSING 6 ENGLEWOOD 6 ENGLEWOOD 6 GREATER GRAND CROSSING 6 ENGLEWOOD 6 GREATER GRAND CROSSING 6 GREATER GRAND CROSSING 6 GREATER GRAND CROSSING | Unverified Partially Verified Unverified Unverified Partially Verified Partially Verified Partially Verified Partially Verified Unverified Unverified Unverified Unverified Unverified Unverified Unverified Partially Verified Partially Verified Partially Verified Unverified Unverified Unverified Unverified | | |
| 20-21-328-031-0000 20-21-319-010-0000 20-21-319-0000 20-21-315-005-0000 20-21-302-020-0000 20-21-302-020-0000 20-21-321-004-0000 20-29-211-018-0000 20-29-211-018-0000 20-29-210-018-0000 20-28-123-019-0000 20-28-208-018-0000 20-21-421-003-0000 20-28-217-007-0000 20-28-219-079-0000 | 7036 S STEWART AVE 6909 S PARNELL AVE 7034 S WENTWORTH AVE 6909 S UNION AVE 627 W 68TH ST 7106 S NORMAL BLVD 7009 S HALSTED ST 7249 S CARPENTER ST 7018 S MORGAN ST 7412 S NORMAL AVE 7248 S MAY ST 117 W 73RD ST 7027 S PRINCETON AVE 6916 S LOOMIS BLVD | Owned by City | C1-2 RT-4 RT-4 RS-3 RT-4 B1-2 RS-3 RT-4 RS-3 RS-3 RS-3 RS-3 RT-4 RS-3 | 6 WEST ENGLEWOOD 6 GREATER GRAND CROSSING 6 ENGLEWOOD 6 GREATER GRAND CROSSING | Unverified Partially Verified Unverified Unverified Partially Verified Partially Verified Partially Verified Partially Verified Unverified Unverified Unverified Unverified Partially Verified Partially Verified Partially Verified Unverified Unverified Unverified Unverified Unverified | | |
| 20-21-328-031-0000 20-21-319-0110-0000 20-21-319-010-0000 20-21-315-005-0000 20-21-302-020-0000 20-21-302-020-0000 20-21-321-004-0000 20-29-211-018-0000 20-29-211-018-0000 20-29-208-041-0000 20-29-208-041-0000 20-28-208-018-0000 20-28-217-007-0000 20-28-217-007-0000 20-28-225-019-0000 | 7036 S STEWART AVE 6930 S PARNELL AVE 7034 S WENTWORTH AVE 6909 S UNION AVE 627 W 68TH ST 7106 S NORMAL BLVD 7009 S HALSTED ST 7249 S CARPENTER ST 7018 S MORGAN ST 7412 S NORMAL AVE 7248 S MAY ST 117 W 73RD ST 7027 S PRINCETON AVE 7331 S HARVARD AVE 6916 S LOOMIS BLVD 7420 S VINCENNES AVE | Owned by City | C1-2 RT-4 RT-4 RT-4 RS-3 RT-4 B1-2 RS-3 RT-4 RS-3 RS-3 RS-3 RS-3 RS-3 RT-4 RT-4 | 6 WEST ENGLEWOOD 6 GREATER GRAND CROSSING 6 ENGLEWOOD 6 ENGLEWOOD 6 GREATER GRAND CROSSING 6 ENGLEWOOD 6 GREATER GRAND CROSSING 6 GREATER GRAND CROSSING 6 WEST ENGLEWOOD 6 WEST ENGLEWOOD | Unverified Partially Verified Unverified Unverified Partially Verified Partially Verified Partially Verified Partially Verified Unverified Unverified Unverified Unverified Partially Verified Unverified Unverified Unverified Unverified Unverified Unverified Partially Verified Unverified Partially Verified Unverified Unverified Unverified Partially Verified Partially Verified | | |
| 20-21-328-031-0000 20-21-319-010-0000 20-21-319-010-0000 20-21-315-005-0000 20-21-302-020-0000 20-21-302-000-0000 20-21-310-00-0000 20-29-211-018-0000 20-29-211-018-0000 20-29-208-018-0000 20-28-123-019-0000 20-28-213-019-0000 20-28-213-019-0000 20-28-211-007-0000 20-208-018-0000 20-21-421-003-0000 20-28-217-007-0000 20-28-215-019-0000 20-28-215-00000 20-28-215-00000 20-28-215-00000 20-28-215-00000 | 7036 S STEWART AVE 6903 S PARNELL AVE 7034 S WENTWORTH AVE 6909 S UNION AVE 6909 S UNION AVE 6709 S UNION AVE 7009 S HALSTED ST 7249 S CARPENTER ST 7018 S MORGAN ST 7412 S NORMAL AVE 7248 S MAY ST 117 W 73RD ST 7027 S PRINCETON AVE 7331 S HARVARD AVE 6916 S LOOMIS BLVD 7420 S VINCENNES AVE 6913 S RACINE AVE | Owned by City | C1-2 RT-4 RT-4 RT-4 RS-3 RT-4 RT-2 RS-3 RT-4 RS-3 RS-3 RS-3 RT-4 RS-3 C1-2 C1-1 | 6 WEST ENGLEWOOD 6 GREATER GRAND CROSSING 6 ENGLEWOOD 6 ENGLEWOOD 6 GREATER GRAND CROSSING 6 ENGLEWOOD 6 GREATER GRAND CROSSING 6 GREATER GRAND CROSSING 6 GREATER GRAND CROSSING 6 WEST ENGLEWOOD 6 GREATER GRAND CROSSING 6 GREATER GRAND CROSSING 6 WEST ENGLEWOOD 6 GREATER GRAND CROSSING 6 GREATER GRAND CROSSING | Unverified Partially Verified Unverified Unverified Partially Verified Partially Verified Partially Verified Partially Verified Unverified Partially Verified Unverified Partially Verified Unverified Unverified Unverified Unverified Unverified Unverified | | |
| 20-21-328-031-0000 20-21-319-0110-0000 20-21-319-010-0000 20-21-315-005-0000 20-21-302-020-0000 20-21-302-020-0000 20-21-321-004-0000 20-29-211-018-0000 20-29-211-018-0000 20-29-208-041-0000 20-29-208-041-0000 20-28-208-018-0000 20-28-217-007-0000 20-28-217-007-0000 20-28-225-019-0000 | 7036 S STEWART AVE 6909 S PARNELL AVE 7034 S WENTWORTH AVE 6909 S UNION AVE 627 W 68TH ST 7106 S NORMAL BLVD 7009 S HALSTED ST 7249 S CARPENTER ST 7018 S MORGAN ST 7412 S NORMAL AVE 7248 S MAY ST 117 W 73RD ST 7027 S PRINCETON AVE 7331 S HARVARD AVE 6916 S LOOMIS BLVD 7420 S VINCENNES AVE 6913 S RACINE AVE 7322 S HALSTED ST | Owned by City | C1-2 RT-4 RT-4 RT-4 R5-3 RT-4 R5-3 RT-4 R5-3 R5-3 RT-4 R5-3 C1-2 C1-1 B1-2 | 6 WEST ENGLEWOOD 6 GREATER GRAND CROSSING 6 ENGLEWOOD 6 ENGLEWOOD 6 ERGATER GRAND CROSSING 6 ENGLEWOOD 6 GREATER GRAND CROSSING 6 GREATER GRAND CROSSING 6 GREATER GRAND CROSSING 6 WEST ENGLEWOOD 6 ENGLET GRAND CROSSING 6 WEST ENGLEWOOD 6 GREATER GRAND CROSSING 6 WEST ENGLEWOOD 6 GREATER GRAND CROSSING 6 ENGLEWOOD 6 ENGLEWOOD 6 ENGLEWOOD | Unverified Verified Unverified Unverified Unverified Unverified Partially Verified Partially Verified Partially Verified Unverified Unverified Unverified Unverified Unverified Unverified Unverified Unverified Partially Verified Partially Verified Unverified | | |
| 20-21-328-031-0000 20-21-319-010-0000 20-21-319-0000 20-21-315-005-0000 20-21-315-005-0000 20-21-302-020-0000 20-21-321-004-0000 20-29-211-018-0000 20-29-211-018-0000 20-29-210-018-0000 20-28-123-019-0000 20-28-208-018-0000 20-21-421-003-0000 20-28-217-007-0000 20-28-217-007-0000 20-28-215-019-0000 20-28-215-019-0000 20-28-215-019-0000 20-29-215-038-0000 20-29-215-038-0000 | 7036 S STEWART AVE 6903 S PARNELL AVE 7034 S WENTWORTH AVE 6909 S UNION AVE 6909 S UNION AVE 6709 S UNION AVE 7009 S HALSTED ST 7249 S CARPENTER ST 7018 S MORGAN ST 7412 S NORMAL AVE 7248 S MAY ST 117 W 73RD ST 7027 S PRINCETON AVE 7331 S HARVARD AVE 6916 S LOOMIS BLVD 7420 S VINCENNES AVE 6913 S RACINE AVE | Owned by City | C1-2 RT-4 RT-4 RT-4 RS-3 RT-4 RT-2 RS-3 RT-4 RS-3 RS-3 RS-3 RT-4 RS-3 C1-2 C1-1 | 6 WEST ENGLEWOOD 6 GREATER GRAND CROSSING 6 ENGLEWOOD 6 ENGLEWOOD 6 GREATER GRAND CROSSING 6 ENGLEWOOD 6 GREATER GRAND CROSSING 6 GREATER GRAND CROSSING 6 GREATER GRAND CROSSING 6 WEST ENGLEWOOD 6 GREATER GRAND CROSSING 6 GREATER GRAND CROSSING 6 WEST ENGLEWOOD 6 GREATER GRAND CROSSING 6 GREATER GRAND CROSSING | Unverified Partially Verified Unverified Unverified Partially Verified Partially Verified Partially Verified Partially Verified Unverified Partially Verified Unverified Partially Verified Unverified Unverified Unverified Unverified Unverified Unverified | | |
| 20-21-328-031-0000 20-21-319-0110-0000 20-21-319-010-0000 20-21-315-005-0000 20-21-302-020-0000 20-21-302-020-0000 20-21-321-004-0000 20-29-211-018-0000 20-29-211-018-0000 20-29-208-041-0000 20-29-208-041-0000 20-28-208-018-0000 20-28-217-007-0000 20-28-217-007-0000 20-28-215-036-0000 20-29-215-036-0000 20-29-215-036-0000 20-28-211-003-0000 | 7036 S STEWART AVE 6930 S PARNELL AVE 7034 S WENTWORTH AVE 6909 S UNION AVE 627 W 68TH ST 7106 S NORMAL BLVD 7009 S HALSTED ST 7249 S CARPENTER ST 7018 S MORGAN ST 7412 S NORMAL AVE 7248 S MAY ST 117 W 73RD ST 7027 S PRINCETON AVE 7331 S HARVARD AVE 6916 S LOOMIS BLVD 7420 S VINCENNES AVE 6913 S RACINE AVE 6913 S RACINE AVE 6913 S RACINE AVE 6913 S HALSTED ST 7217 S YALE AVE | Owned by City | C1-2 RT-4 RT-4 RT-4 R5-3 RT-4 B1-2 R5-3 RT-4 R5-3 R5-3 RT-4 RF-3 C1-2 C1-1 C1-2 RT-4 | 6 WEST ENGLEWOOD 6 GREATER GRAND CROSSING 6 ENGLEWOOD 6 ENGLEWOOD 6 GREATER GRAND CROSSING 6 ENGLEWOOD 6 GREATER GRAND CROSSING 6 GREATER GRAND CROSSING 6 GREATER GRAND CROSSING 6 WEST ENGLEWOOD 6 GREATER GRAND CROSSING 6 ENGLEWOOD 6 ENGLEWOOD 6 ENGLEWOOD 6 GREATER GRAND CROSSING | Unverified Partially Verified Unverified Unverified Partially Verified Partially Verified Partially Verified Partially Verified Unverified | | |
| 20-21-328-031-0000 20-21-319-010-0000 20-21-319-010-0000 20-21-315-005-0000 20-21-315-005-0000 20-21-315-005-0000 20-21-321-004-0000 20-22-31-108-0000 20-29-211-018-0000 20-28-123-019-0000 20-28-123-019-0000 20-28-208-018-0000 20-21-421-003-0000 20-28-219-0000 20-28-219-0000 20-28-219-0000 20-28-219-0000 20-28-215-036-0000 20-29-215-036-0000 20-28-211-003-0000 20-28-211-003-0000 | 7036 S STEWART AVE 6930 S PARNELL AVE 7034 S WENTWORTH AVE 6909 S UNION AVE 627 W 68TH ST 7106 S NORMAL BLVD 7009 S HALSTED ST 7249 S CARPENTER ST 7018 S MORGAN ST 7412 S NORMAL AVE 7248 S MAY ST 117 W 73RD ST 7027 S PRINCETON AVE 7331 S HARVARD AVE 6916 S LOOMIS BLVD 7420 S VINCENNES AVE 6913 S RACINE AVE 6913 S RACINE AVE 6933 S ELIZABETH ST 7441 S STEWART AVE 6824 S PEORIA ST | Owned by City | C1-2 RT-4 RT-4 RT-4 RT-4 RT-4 RT-4 B1-2 RS-3 RS-3 RS-3 RS-3 RS-3 RS-3 RT-4 RT-4 RS-3 RS-3 RS-3 RT-4 RT-4 RT-4 RT-4 RT-4 RT-4 RT-4 RT-4 | 6 WEST ENGLEWOOD 6 GREATER GRAND CROSSING 6 ENGLEWOOD 6 ENGLEWOOD 6 GREATER GRAND CROSSING 6 ENGLEWOOD 6 GREATER GRAND CROSSING 6 GREATER GRAND CROSSING 6 GREATER GRAND CROSSING 6 WEST ENGLEWOOD 6 ENGLEWOOD 6 GREATER GRAND CROSSING 6 GREATER GRAND CROSSING 6 WEST ENGLEWOOD 6 GREATER GRAND CROSSING 6 ENGLEWOOD 6 GREATER GRAND CROSSING 6 WEST ENGLEWOOD | Unverified Partially Verified Unverified Unverified Partially Verified Partially Verified Partially Verified Partially Verified Unverified | | |
| 20-21-328-031-0000 20-21-319-010-0000 20-21-319-010-0000 20-21-315-005-0000 20-21-315-005-0000 20-21-312-005-0000 20-21-321-004-0000 20-21-321-004-0000 20-22-11-31-004-0000 20-28-123-019-0000 20-28-123-019-0000 20-28-123-019-0000 20-21-421-003-0000 20-28-123-019-0000 20-28-215-019-0000 20-28-215-019-0000 20-28-215-036-0000 20-29-215-036-0000 20-29-215-036-0000 20-28-233-010-0000 20-28-233-010-0000 20-28-233-010-0000 20-28-233-010-0000 20-28-233-010-0000 20-28-233-010-0000 20-28-233-010-0000 20-28-233-010-0000 20-28-233-010-0000 20-20-213-033-0000 20-20-213-033-0000 20-20-213-033-0000 20-20-213-033-0000 20-20-213-033-0000 20-20-213-033-0000 20-20-213-033-0000 | 7036 S STEWART AVE 6909 S PARNELL AVE 7034 S WENTWORTH AVE 6909 S UNION AVE 627 W 68TH ST 7106 S NORMAL BLVD 7009 S HALSTED ST 7249 S CARPENTER ST 7018 S MORGAN ST 7412 S NORMAL AVE 7248 S MAY ST 117 W 73RD ST 7027 S PRINCETON AVE 7331 S HARVARD AVE 6916 S LOOMIS BLVD 7420 S VINCENNES AVE 6913 S RACINE AVE 7322 S HALSTED ST 7217 S YALE AVE 6933 S ELIZABETH ST 7441 S STEWART AVE 6824 S PEORIA ST 6824 S PEORIA ST 6824 S PEORIA ST | Owned by City | C1-2 RT-4 RT-4 RT-4 RT-4 RT-4 RT-4 RT-4 RS-3 RT-4 RS-3 RS-3 RT-4 RS-3 C1-2 C1-1 B1-2 RT-4 RS-3 RT-4 RS-3 RT-4 RT-4 RS-3 RT-4 RT-4 RT-4 RT-4 RT-4 RT-4 RT-4 RT-4 | 6 WEST ENGLEWOOD 6 GREATER GRAND CROSSING 6 ENGLEWOOD 6 ENGLEWOOD 6 GREATER GRAND CROSSING 6 ENGLEWOOD 6 GREATER GRAND CROSSING 6 ENGLEWOOD 6 GREATER GRAND CROSSING 6 ENGLEWOOD 6 GREATER GRAND CROSSING 6 ENGLEWOOD 6 GREATER GRAND CROSSING | Unverified Partially Verified Unverified Unverified Unverified Partially Verified Partially Verified Partially Verified Unverified Partially Verified Unverified Partially Verified | | |
| 20-21-328-031-0000 20-21-319-010-0000 20-21-319-010-0000 20-21-315-005-0000 20-21-315-005-0000 20-21-302-020-0000 20-21-321-004-0000 20-29-211-018-0000 20-29-211-018-0000 20-28-128-019-0000 20-28-128-019-0000 20-28-208-041-0000 20-28-211-003-0000 20-28-217-007-0000 20-28-215-036-0000 20-28-215-036-0000 20-28-211-003-0000 20-28-211-003-0000 20-28-211-003-0000 20-28-211-003-0000 20-28-211-003-0000 20-28-211-003-0000 20-28-211-003-0000 20-28-23-010-0000 20-28-23-010-0000 20-28-23-010-0000 20-28-23-010-0000 20-28-23-010-0000 20-28-23-010-0000 20-28-23-010-0000 20-28-23-010-0000 20-28-23-010-0000 20-28-23-010-0000 20-28-23-010-0000 20-28-23-010-0000 20-28-23-010-0000 20-28-23-010-0000 20-28-23-010-0000 20-28-23-010-0000 20-28-209-024-0000 | 7036 S STEWART AVE 6903 S PARNELL AVE 7034 S WENTWORTH AVE 6909 S UNION AVE 627 W 68TH ST 7106 S NORMAL BLVD 7009 S HALSTED ST 7249 S CARPENTER ST 7018 S MORGAN ST 7412 S NORMAL AVE 7248 S MAY ST 117 W 73RD ST 7027 S PRINCETON AVE 7331 S HARVARD AVE 6916 S LOOMIS BLVD 7420 S VINCENNES AVE 6913 S RACINE AVE 7232 S HALSTED ST 7217 S YALE AVE 6933 S ELIZABETH ST 7441 S STEWART AVE 6824 S PEORIA ST 6829 S HARVARD AVE 7246 S PRINCETON AVE | Owned by City | C1-2 RT-4 RT-4 RT-4 R5-3 RT-4 R5-3 RT-4 R5-3 RT-4 R5-3 RT-4 R5-3 C1-2 C1-1 B1-2 RT-4 R5-3 RT-4 R5-3 RT-4 R5-3 RT-4 R5-3 RT-4 R5-3 RT-4 RT-4 R5-3 RT-4 RT-4 RT-4 RT-4 RT-4 RT-4 RT-4 RT-4 | 6 WEST ENGLEWOOD 6 GREATER GRAND CROSSING 6 ENGLEWOOD 6 ENGLEWOOD 6 GREATER GRAND CROSSING 6 ENGLEWOOD 6 GREATER GRAND CROSSING 6 GREATER GRAND CROSSING 6 GREATER GRAND CROSSING 6 GREATER GRAND CROSSING 6 ENGLEWOOD 6 GREATER GRAND CROSSING 6 WEST ENGLEWOOD 6 GREATER GRAND CROSSING 6 WEST ENGLEWOOD 6 GREATER GRAND CROSSING 6 GREATER GRAND CROSSING 6 GREATER GRAND CROSSING | Unverified Verified Unverified Unverified Unverified Unverified Partially Verified Partially Verified Partially Verified Unverified Unverified Unverified Unverified Unverified Unverified Verified Verified Verified Verified Unverified Partially Verified Unverified Unverified Unverified Unverified Unverified Unverified Unverified | | |
| 20-21-328-031-0000 20-21-319-0110-0000 20-21-319-010-0000 20-21-315-005-0000 20-21-302-020-0000 20-21-302-020-0000 20-21-302-0000 20-22-11-018-0000 20-29-211-018-0000 20-29-211-018-0000 20-29-208-041-0000 20-28-208-018-0000 20-28-217-007-0000 20-28-217-007-0000 20-28-217-007-0000 20-28-217-007-0000 20-28-217-007-0000 20-28-217-007-0000 20-28-217-007-0000 20-28-217-007-0000 20-28-217-007-0000 20-28-217-007-0000 20-28-217-007-0000 20-29-215-036-0000 20-28-210-0000 20-28-210-0000 20-28-210-0000 20-28-210-0000 20-28-210-0000 20-28-29-00000 20-28-29-00000 20-28-29-00000 20-28-29-00000 20-28-29-000000 20-28-29-000000 20-28-20-00000000000000000000000 | 7036 S STEWART AVE 6930 S PARNELL AVE 7034 S WENTWORTH AVE 6909 S UNION AVE 627 W 68TH ST 7106 S NORMAL BLVD 7009 S HALSTED ST 7249 S CARPENTER ST 7018 S MORGAN ST 7412 S NORMAL AVE 7248 S MAY ST 117 W 73RD ST 7027 S PRINCETON AVE 7331 S HARVARD AVE 6916 S LOOMIS BLVD 7420 S VINCENNES AVE 6913 S RACINE AVE 6933 S RACINE AVE 6933 S ELIZABETH ST 7411 S TWALE AVE 6933 S ELIZABETH ST 7441 S STEWART AVE 6824 S PEORIA ST 6929 S HARVARD AVE 7426 S PRINCETON AVE 7332 S HALSTED ST 7217 S YALE AVE | Owned by City | C1-2 RT-4 RT-4 RT-4 RT-4 RT-4 B1-2 RS-3 RS-3 RS-3 RS-3 RS-3 RT-4 RS-3 RT-4 RT-4 RS-3 RT-4 RT-4 RS-3 RT-4 RT-4 RS-3 RT-4 RT-4 RT-4 RT-4 RT-4 RT-4 RT-4 RT-4 | 6 WEST ENGLEWOOD 6 GREATER GRAND CROSSING 6 ENGLEWOOD 6 ENGLEWOOD 6 GREATER GRAND CROSSING 6 ENGLEWOOD 6 GREATER GRAND CROSSING 6 GREATER GRAND CROSSING 6 GREATER GRAND CROSSING 6 WEST ENGLEWOOD 6 ENGLEWOOD 6 GREATER GRAND CROSSING 6 GREATER GRAND CROSSING 6 WEST ENGLEWOOD 6 GREATER GRAND CROSSING 6 ENGLEWOOD 6 GREATER GRAND CROSSING 6 WEST ENGLEWOOD 6 GREATER GRAND CROSSING 6 ENGLEWOOD 6 GREATER GRAND CROSSING 6 ENGLEWOOD 6 GREATER GRAND CROSSING | Unverified Verified | | |
| 20-21-328-031-0000 20-21-319-010-0000 20-21-319-010-0000 20-21-315-005-0000 20-21-315-005-0000 20-21-315-005-0000 20-21-321-004-0000 20-21-321-004-0000 20-29-210-1108-0000 20-28-123-019-0000 20-28-123-019-0000 20-28-123-019-0000 20-28-123-019-0000 20-28-123-019-0000 20-28-208-018-0000 20-28-215-007-0000 20-28-215-0000 20-28-215-0000 20-28-215-0000 20-28-215-0000 20-28-215-0000 20-28-215-0000 20-28-23-010-0000 20-28-23-010-0000 20-28-23-010-0000 20-28-29-0000 20-28-29-0000 20-28-29-0000 20-28-29-0000 20-28-29-0000 20-28-29-0000 20-28-29-0000 20-28-29-0000 20-28-29-00000 20-28-29-0000 20-28-29-0000 20-28-15-025-0000 | 7036 S STEWART AVE 6909 S PARNELL AVE 7034 S WENTWORTH AVE 6909 S UNION AVE 627 W 68TH ST 7106 S NORMAL BLVD 7009 S HALSTED ST 7249 S CARPENTER ST 7118 S MORGAN ST 7412 S NORMAL AVE 7248 S MAY ST 117 W 73RD ST 7027 S PRINCETON AVE 7331 S HARVARD AVE 6916 S LOOMIS BLVD 7420 S VINCENNES AVE 6913 S RACINE AVE 7232 S HALSTED ST 7217 S VALE AVE 6933 S ELIZABETH ST 7441 S STEWART AVE 6824 S PEORIA ST 6824 S PEORIA ST 6824 S PEORIA ST 6829 S HARVARD AVE 7246 S PRINCETON AVE 7246 S PRINCETON AVE 7247 S STEWART AVE 6824 S PEORIA ST 6829 S HARVARD AVE 7246 S PRINCETON AVE 7213 S NORMAL BLVD 637 W 69TH ST | Owned by City | C1-2 RT-4 RT-4 RT-4 RT-4 RT-4 RT-4 RT-4 RS-3 RT-4 RS-3 RS-3 RT-4 RS-3 C1-2 RT-4 RS-3 RT-4 RT-4 RS-3 RT-4 RT-4 RT-4 RT-4 RT-4 RT-4 RT-4 RT-4 | 6 WEST ENGLEWOOD 6 GREATER GRAND CROSSING 6 ENGLEWOOD 6 ENGLEWOOD 6 GREATER GRAND CROSSING 6 ENGLEWOOD 6 GREATER GRAND CROSSING 6 WEST ENGLEWOOD 6 GREATER GRAND CROSSING 6 WEST ENGLEWOOD 6 GREATER GRAND CROSSING 6 ENGLEWOOD 6 ENGLEWOOD | Unverified Partially Verified Unverified Unverified Partially Verified Partially Verified Partially Verified Partially Verified Unverified Partially Verified Unverified Partially Verified Unverified Partially Verified Unverified Partially Verified Unverified | | |
| 20-21-328-031-0000 20-21-319-010-0000 20-21-319-010-0000 20-21-315-005-0000 20-21-315-005-0000 20-21-302-020-0000 20-21-302-020-0000 20-21-321-004-0000 20-29-211-018-0000 20-29-211-018-0000 20-29-208-041-0000 20-28-208-018-0000 20-21-421-003-0000 20-28-217-007-0000 20-28-215-019-0000 20-28-215-019-0000 20-28-215-036-0000 20-28-211-003-0000 20-29-215-036-0000 20-28-211-003-0000 20-28-211-003-0000 20-28-211-003-0000 20-28-211-003-0000 20-28-211-003-0000 20-28-211-003-0000 20-28-211-003-0000 20-28-211-003-0000 20-28-211-003-0000 20-28-211-003-0000 20-28-211-003-0000 20-28-211-003-0000 20-28-211-003-0000 20-28-211-003-0000 20-28-21-003-0000 20-28-21-03-003-0000 20-28-21-03-003-0000 20-28-21-03-003-0000 20-27-03-003-0000 | 7036 S STEWART AVE 6903 S PARNELL AVE 7034 S WENTWORTH AVE 6909 S UNION AVE 627 W 68TH ST 7106 S NORMAL BLVD 7009 S HALSTED ST 7249 S CARPENTER ST 7018 S MORGAN ST 7412 S NORMAL AVE 7248 S MAY ST 117 W 73RD ST 7027 S PRINCETON AVE 7331 S HARVARD AVE 6916 S LOOMIS BLVD 7420 S VINCENNES AVE 6913 S RACINE AVE 7232 S HALSTED ST 7217 S YALE AVE 6933 S ELIZABETH ST 7441 S STEWART AVE 6824 S PEORIA ST 6829 S HARVARD AVE 7246 S PRINCETON AVE 7313 S NORMAL BLVD 6734 S PEORIA ST 6824 S PEORIA ST 6824 S PEORIA ST 6829 S HARVARD AVE 7246 S PRINCETON AVE 7113 S NORMAL BLVD 637 W 69TH ST 7513 S RHODES AVE | Owned by City | C1-2 RT-4 RT-4 RT-4 RT-4 RT-4 RT-4 RT-4 RT-4 | 6 WEST ENGLEWOOD 6 GREATER GRAND CROSSING 6 ENGLEWOOD 6 ENGLEWOOD 6 ERGATER GRAND CROSSING 6 ENGLEWOOD 6 ERGATER GRAND CROSSING 6 GREATER GRAND CROSSING 6 GREATER GRAND CROSSING 6 GREATER GRAND CROSSING 6 ENGLEWOOD 6 GREATER GRAND CROSSING 6 WEST ENGLEWOOD 6 GREATER GRAND CROSSING 6 ENGLEWOOD 6 GREATER GRAND CROSSING | Unverified Partially Verified Unverified Unverified Unverified Partially Verified Partially Verified Partially Verified Partially Verified Unverified Unverified Unverified Unverified Unverified Partially Verified Partially Verified Unverified | | |
| 20-21-328-031-0000 20-21-319-010-0000 20-21-319-010-0000 20-21-315-005-0000 20-21-302-020-0000 20-21-302-020-0000 20-21-302-020-0000 20-22-11-018-0000 20-29-211-018-0000 20-29-208-041-0000 20-28-123-019-0000 20-28-123-019-0000 20-28-217-007-0000 20-28-217-007-0000 20-28-217-007-0000 20-28-217-007-0000 20-28-217-007-0000 20-28-217-007-0000 20-28-217-007-0000 20-28-217-007-0000 20-29-215-036-0000 20-28-210-0000 20-28-210-0000 20-28-210-0000 20-28-210-0000 20-28-210-0000 20-28-210-0000 20-28-210-0000 20-28-210-0000 20-28-108-0000 20-28-108-0000 20-28-108-0000 20-28-108-0000 20-28-108-0000 20-28-108-0000 20-28-108-0000 20-28-108-000000 20-28-108-00000 20-28-108-0000000 20-28-108-000000000000000000000000000000 | 7036 S STEWART AVE 6930 S PARNELL AVE 7034 S WENTWORTH AVE 6909 S UNION AVE 627 W 68TH ST 7106 S NORMAL BLVD 7009 S HALSTED ST 7249 S CARPENTER ST 7018 S MORGAN ST 7412 S NORMAL AVE 7248 S MAY ST 117 W 73RD ST 7027 S PRINCETON AVE 7331 S HARVARD AVE 6913 S LORONIS BLVD 7420 S VINCENNES AVE 6913 S RACINE AVE 6913 S RACINE AVE 6933 S ELIZABETH ST 7217 S YALE AVE 6933 S ELIZABETH ST 7441 S STEWART AVE 6824 S PEORIA ST 6929 S HARVARD AVE 7133 NORMAL BLVD 637 W 69TH ST 7513 S RHODES AVE 7532 S HALDETON AVE 7513 S RHODES AVE | Owned by City | C1-2 RT-4 RT-4 RT-4 RT-4 RT-4 RT-4 RT-4 RS-3 RT-4 RS-3 RT-4 RS-3 RT-4 RS-3 RT-4 RS-3 RT-4 RS-3 RT-4 RS-3 RT-4 RS-3 RT-4 RS-3 RT-4 RS-3 RT-4 RT-4 RS-3 RT-4 RT-4 RS-3 RT-4 RT-4 RS-3 RT-4 RT-4 RT-4 RT-4 RT-4 RT-4 RT-4 RT-4 | 6 WEST ENGLEWOOD 6 GREATER GRAND CROSSING 6 ENGLEWOOD 6 ENGLEWOOD 6 GREATER GRAND CROSSING 6 ENGLEWOOD 6 GREATER GRAND CROSSING 6 GREATER GRAND CROSSING 6 GREATER GRAND CROSSING 6 GREATER GRAND CROSSING 6 WEST ENGLEWOOD 6 GREATER GRAND CROSSING 6 WEST ENGLEWOOD 6 GREATER GRAND CROSSING 6 WEST ENGLEWOOD 6 GREATER GRAND CROSSING 6 ENGLEWOOD 6 GREATER GRAND CROSSING 6 GREATER GRAND CROSSING 6 GREATER GRAND CROSSING 6 ENGLEWOOD 6 GREATER GRAND CROSSING | Unverified Partially Verified Unverified Unverified Unverified Partially Verified Partially Verified Partially Verified Partially Verified Unverified | | |
| 20-21-328-031-0000 20-21-319-010-0000 20-21-319-010-0000 20-21-315-005-0000 20-21-315-005-0000 20-21-302-020-0000 20-21-321-004-0000 20-29-211-018-0000 20-29-211-018-0000 20-28-123-019-0000 20-28-123-019-0000 20-28-123-019-0000 20-28-123-019-0000 20-28-213-019-0000 20-28-213-019-0000 20-28-213-019-0000 20-28-213-019-0000 20-28-213-019-0000 20-28-213-019-0000 20-28-213-019-0000 20-28-213-019-0000 20-28-213-019-0000 20-28-213-019-0000 20-28-213-019-0000 20-28-213-019-0000 20-28-213-019-0000 20-28-213-019-0000 20-28-213-019-0000 20-28-213-019-0000 20-28-213-019-0000 20-28-29-024-0000 20-28-309-024-0000 20-28-309-025-0000 20-28-300-025-0000 20-28-300-025-0000 20-28-300-025-0000 20-28-309-055-0000 20-28-309-055-0000 20-28-309-055-0000 20-28-309-055-0000 | 7036 S STEWART AVE 6909 S PARNELL AVE 7034 S WENTWORTH AVE 6909 S UNION AVE 627 W 68TH ST 7106 S NORMAL BLVD 7009 S HALSTED ST 7249 S CARPENTER ST 7118 S MORGAN ST 7412 S NORMAL AVE 7248 S MAY ST 117 W 73RD ST 7027 S PRINCETON AVE 7331 S HARVARD AVE 6916 S LOOMIS BLVD 7420 S VINCENNES AVE 6913 S RACINE AVE 7232 S HALSTED ST 7217 S YALE AVE 6933 S ELIZABETH ST 7441 S STEWART AVE 6824 S PEORIA ST 6824 S PEORIA ST 6929 S HARVARD AVE 7236 S PRINCETON AVE 7313 S RORMAL BLVD 637 W 69TH ST 513 S RORMAL BLVD 637 W 69TH ST | Owned by City | C1-2 RT-4 RT-4 RT-4 RT-4 RT-4 RT-4 RT-4 RS-3 RT-4 RS-3 RS-3 RT-4 RS-3 C1-2 C1-1 B1-2 RT-4 RS-3 RT-4 RS-3 RT-4 RS-3 RT-4 RS-3 RT-4 RS-3 RT-4 RT-4 RS-3 RT-4 RT-4 RS-3 RT-4 RS-3 RT-4 RT-4 RT-4 RT-4 RT-4 RT-4 RT-4 RT-4 | 6 WEST ENGLEWOOD 6 GREATER GRAND CROSSING 6 ENGLEWOOD 6 ENGLEWOOD 6 GREATER GRAND CROSSING 6 ENGLEWOOD 6 GREATER GRAND CROSSING 6 GREATER GRAND CROSSING 6 GREATER GRAND CROSSING 6 GREATER GRAND CROSSING 6 WEST ENGLEWOOD 6 GREATER GRAND CROSSING 6 ENGLEWOOD 6 GREATER GRAND CROSSING 6 WEST ENGLEWOOD 6 GREATER GRAND CROSSING 6 WEST ENGLEWOOD 6 GREATER GRAND CROSSING 6 WEST ENGLEWOOD 6 GREATER GRAND CROSSING 6 ENGLEWOOD 6 ENGLEWOOD 6 ENGLEWOOD 6 ENGLEWOOD 6 WEST ENGLEWOOD | Unverified Partially Verified Unverified Unverified Unverified Partially Verified Partially Verified Partially Verified Partially Verified Unverified Partially Verified Unverified Unverified Unverified Unverified Partially Verified Unverified Partially Verified Unverified Partially Verified Unverified Unverified Unverified | | |
| 20-21-328-031-0000 20-21-319-010-0000 20-21-319-010-0000 20-21-315-005-0000 20-21-315-005-0000 20-21-302-020-0000 20-21-302-020-0000 20-21-321-004-0000 20-29-211-018-0000 20-29-211-018-0000 20-29-208-041-0000 20-28-208-018-0000 20-21-421-003-0000 20-28-217-007-0000 20-28-217-007-0000 20-28-215-019-0000 20-28-225-019-0000 20-28-225-019-0000 20-28-221-003-0000 20-29-215-036-0000 20-28-211-003-0000 20-28-223-014-0000 20-28-223-014-0000 20-28-223-014-0000 20-28-23-015-0000 20-28-23-015-0000 20-28-300-025-0000 20-28-300-025-0000 20-28-300-025-0000 20-28-300-025-0000 20-29-315-024-0000 20-29-315-036-0000 20-29-315-036-0000 20-21-315-025-0000 20-21-315-025-0000 20-21-315-025-0000 20-21-315-025-0000 | 7036 S STEWART AVE 6903 S PARNELL AVE 7034 S WENTWORTH AVE 6909 S UNION AVE 627 W 68TH ST 7106 S NORMAL BLVD 7009 S HALSTED ST 7249 S CARPENTER ST 7018 S MORGAN ST 7412 S NORMAL AVE 7248 S MAY ST 117 W 73RD ST 7027 S PRINCETON AVE 7331 S HARVARD AVE 6916 S LOOMIS BLVD 7420 S VINCENNES AVE 6913 S RACINE AVE 7232 S HALSTED ST 7217 S YALE AVE 6933 S ELIZABETH ST 7441 S STEWART AVE 6824 S PEORIA ST 6829 S HARWARD AVE 7246 S PRINCETON AVE 7331 S NORMAL BLVD 637 W 69TH ST 7513 S RHODES AVE 6933 S ELIZABETH ST 7441 S STEWART AVE 6824 S PEORIA ST 6824 S PEORIA ST 6824 S PEORIA ST 7346 S PRINCETON AVE 7351 S RHODES AVE 7352 S EMERALD AVE 7352 S EMERALD AVE 6312 S FMERALD AVE 641 W 69TH ST | Owned by City | C1-2 RT-4 RT-4 RT-4 RT-4 RT-4 RT-4 RT-4 RT-4 | 6 WEST ENGLEWOOD 6 GREATER GRAND CROSSING 6 ENGLEWOOD 6 GREATER GRAND CROSSING 6 GREATER GRAND CROSSING 6 GREATER GRAND CROSSING 6 GREATER GRAND CROSSING 6 ENGLEWOOD 6 GREATER GRAND CROSSING 6 ENGLEWOOD 6 GREATER GRAND CROSSING 6 ENGLEWOOD 6 GREATER GRAND CROSSING 6 WEST ENGLEWOOD 6 GREATER GRAND CROSSING 6 ENGLEWOOD 6 WEST ENGLEWOOD 6 WEST ENGLEWOOD 6 WEST ENGLEWOOD | Unverified Partially Verified Unverified Unverified Unverified Partially Verified Partially Verified Partially Verified Partially Verified Unverified Unverified Unverified Partially Verified Partially Verified Unverified | | |
| 20-21-328-031-0000 20-21-319-010-0000 20-21-319-010-0000 20-21-315-005-0000 20-21-302-020-0000 20-21-302-020-0000 20-21-321-004-0000 20-29-211-018-0000 20-29-211-018-0000 20-28-123-019-0000 20-28-123-019-0000 20-28-123-019-0000 20-28-123-019-0000 20-28-217-007-0000 20-28-217-007-0000 20-28-217-007-0000 20-28-217-007-0000 20-28-217-007-0000 20-28-217-007-0000 20-28-217-007-0000 20-28-217-007-0000 20-28-217-007-0000 20-28-211-003-0000 20-29-215-036-0000 20-28-210-0000 20-28-210-0000 20-28-210-0000 20-28-210-0000 20-28-210-0000 20-28-210-0000 20-28-20-0000 20-28-20-0000 20-28-20-0000 20-28-20-0000 20-28-20-0000 20-28-20-0000 20-28-20-0000 20-28-20-0000 20-28-20-0000 20-28-20-0000 20-28-20-0000 20-28-20-0000 20-28-20-0000 20-28-20-0000 20-28-20-0000 20-28-20-0000 20-28-20-0000 20-28-20-0000 20-28-20-0000 20-28-20-0000 | 7036 S STEWART AVE 6909 S PARNELL AVE 7034 S WENTWORTH AVE 6909 S UNION AVE 627 W 68TH ST 7106 S NORMAL BLVD 7009 S HALSTED ST 7249 S CARPENTER ST 7117 W 73RD ST 7117 W 73 | Owned by City | C1-2 RT-4 RT-4 RT-4 RT-4 RT-4 RT-4 RT-4 RS-3 RT-4 RS-3 RS-3 RT-4 RS-3 C1-2 C1-1 B1-2 RT-4 RS-3 RT-4 RS-3 RT-4 RS-3 RT-4 RS-3 RT-4 RS-3 RT-4 RT-4 RS-3 RT-4 RT-4 RS-3 RT-4 RS-3 RT-4 RT-4 RT-4 RT-4 RT-4 RT-4 RT-4 RT-4 | 6 WEST ENGLEWOOD 6 GREATER GRAND CROSSING 6 ENGLEWOOD 6 ENGLEWOOD 6 GREATER GRAND CROSSING 6 ENGLEWOOD 6 GREATER GRAND CROSSING 6 GREATER GRAND CROSSING 6 GREATER GRAND CROSSING 6 GREATER GRAND CROSSING 6 WEST ENGLEWOOD 6 GREATER GRAND CROSSING 6 ENGLEWOOD 6 GREATER GRAND CROSSING 6 GREATER GRAND CROSSING 6 ENGLEWOOD 6 GREATER GRAND CROSSING 6 WEST ENGLEWOOD 6 GREATER GRAND CROSSING 6 WEST ENGLEWOOD 6 GREATER GRAND CROSSING 6 ENGLEWOOD | Unverified Verified | | |
| 20-21-328-031-0000 20-21-319-010-0000 20-21-319-010-0000 20-21-315-005-0000 20-21-315-005-0000 20-21-302-020-0000 20-21-302-020-0000 20-21-321-004-0000 20-29-211-018-0000 20-29-211-018-0000 20-29-208-041-0000 20-28-208-018-0000 20-21-421-003-0000 20-28-217-007-0000 20-28-217-007-0000 20-28-215-019-0000 20-28-225-019-0000 20-28-225-019-0000 20-28-221-003-0000 20-29-215-036-0000 20-28-211-003-0000 20-28-223-014-0000 20-28-223-014-0000 20-28-223-014-0000 20-28-23-015-0000 20-28-23-015-0000 20-28-300-025-0000 20-28-300-025-0000 20-28-300-025-0000 20-28-300-025-0000 20-29-315-024-0000 20-29-315-036-0000 20-29-315-036-0000 20-21-315-025-0000 20-21-315-025-0000 20-21-315-025-0000 20-21-315-025-0000 | 7036 S STEWART AVE 6903 S PARNELL AVE 7034 S WENTWORTH AVE 6909 S UNION AVE 627 W 68TH ST 7106 S NORMAL BLVD 7009 S HALSTED ST 7249 S CARPENTER ST 7018 S MORGAN ST 7412 S NORMAL AVE 7248 S MAY ST 117 W 73RD ST 7027 S PRINCETON AVE 7331 S HARVARD AVE 6916 S LOOMIS BLVD 7420 S VINCENNES AVE 6913 S RACINE AVE 7232 S HALSTED ST 7217 S YALE AVE 6933 S ELIZABETH ST 7441 S STEWART AVE 6824 S PEORIA ST 6829 S HARWARD AVE 7246 S PRINCETON AVE 7331 S NORMAL BLVD 637 W 69TH ST 7513 S RHODES AVE 6933 S ELIZABETH ST 7441 S STEWART AVE 6824 S PEORIA ST 6824 S PEORIA ST 6824 S PEORIA ST 7346 S PRINCETON AVE 7351 S RHODES AVE 7352 S EMERALD AVE 7352 S EMERALD AVE 6312 S FMERALD AVE 641 W 69TH ST | Owned by City | C1-2 RT-4 RT-4 RT-4 RT-4 RT-4 RT-4 RT-4 R5-3 RT-4 R5-3 RT-4 R5-3 RT-4 R5-3 RT-4 R5-3 RT-4 R5-3 RT-4 R5-3 RT-4 R5-3 RT-4 R5-3 RT-4 R5-3 RT-4 R5-3 RT-4 R5-3 RT-4 R5-3 RT-4 R5-3 RT-4 R5-3 RT-4 R5-3 RT-4 R5-3 RT-4 R5-3 RT-4 R5-3 RT-4 R5-3 RT-4 R5-3 RT-4 R5-3 RT-4 R5-3 RT-4 R5-3 RT-4 R5-3 RT-4 R5-3 RT-4 R5-3 RT-4 R5-3 RT-4 R5-3 RT-4 R5-3 RT-4 R5-3 RT-4 R5-3 RT-4 R5-3 RT-4 R5-3 RT-4 R5-3 RT-4 R5-3 RT-4 R5-3 RT-4 R5-3 RT-4 R5-3 RT-4 R5-3 RT-4 R5-3 RT-4 R5-3 RT-4 R5-3 RT-4 R5-3 RT-4 R5-3 RT-4 R5-3 RT-4 R5-3 RT-4 R5-3 RT-4 R5-3 RT-4 R5-3 RT-4 R5-3 RT-4 R5-3 RT-4 R5-3 RT-4 R5-3 RT-4 R5-3 RT-4 R5-3 RT-4 R5-3 RT-4 R5-3 RT-4 R5-3 RT-4 R5-3 RT-4 R5-3 RT-4 R5-3 RT-4 R5-3 RT-4 R5-3 RT-4 R5-3 RT-4 R5-3 RT-4 R5-3 RT-4 R5-3 RT-4 R5-3 RT-4 R5-3 RT-4 R5-3 RT-4 R5-3 RT-4 R5-3 RT-4 R5-3 RT-4 R5-3 RT-4 R5-3 RT-4 R5-3 RT-4 R5-3 RT-4 R5-3 RT-4 R5-3 RT-4 R5-3 RT-4 R5-3 RT-4 R5-3 RT-4 R5-3 RT-4 R5-3 RT-4 R5-3 RT-4 R5-3 RT-4 R5-3 RT-4 R5-3 RT-4 R5-3 RT-4 R5-3 RT-4 R5-3 RT-4 R5-3 RT-4 R5-3 RT-4 R5-3 RT-4 R5-3 RT-4 R5-3 RT-4 R5-3 RT-4 R5-3 RT-4 R5-3 RT-4 R5-3 RT-4 R5-3 RT-4 R5-3 RT-4 R5-3 RT-4 R5-3 R5-3 R5-3 R5-3 R5-3 R5-3 R5-3 R5-3 | 6 WEST ENGLEWOOD 6 GREATER GRAND CROSSING 6 ENGLEWOOD 6 GREATER GRAND CROSSING 6 GREATER GRAND CROSSING 6 GREATER GRAND CROSSING 6 GREATER GRAND CROSSING 6 ENGLEWOOD 6 GREATER GRAND CROSSING 6 ENGLEWOOD 6 GREATER GRAND CROSSING 6 ENGLEWOOD 6 GREATER GRAND CROSSING 6 WEST ENGLEWOOD 6 GREATER GRAND CROSSING 6 ENGLEWOOD 6 WEST ENGLEWOOD 6 WEST ENGLEWOOD 6 WEST ENGLEWOOD | Unverified Partially Verified Unverified Unverified Unverified Partially Verified Partially Verified Partially Verified Partially Verified Unverified Unverified Unverified Partially Verified Partially Verified Unverified | | |
| 20-21-328-031-0000 20-21-319-010-0000 20-21-319-010-0000 20-21-315-005-0000 20-21-315-005-0000 20-21-302-020-0000 20-21-321-004-0000 20-29-211-018-0000 20-29-211-018-0000 20-28-123-019-0000 20-28-123-019-0000 20-28-123-019-0000 20-28-123-019-0000 20-28-213-019-0000 20-28-213-019-0000 20-28-213-019-0000 20-28-213-019-0000 20-28-213-019-0000 20-28-213-019-0000 20-28-213-019-0000 20-28-213-019-0000 20-28-213-019-0000 20-28-213-019-0000 20-28-213-019-0000 20-28-213-019-0000 20-28-213-019-0000 20-28-213-019-0000 20-28-213-019-0000 20-28-213-019-0000 20-28-309-025-0000 20-21-315-025-0000 20-21-315-025-0000 20-21-315-025-0000 20-21-315-025-0000 20-21-315-025-0000 20-21-315-025-0000 20-28-123-000-0000 20-28-123-000-0000 20-28-123-000-0000 20-28-123-000-0000 20-28-123-008-0000 | 7036 S STEWART AVE 6909 S PARNELL AVE 7034 S WENTWORTH AVE 6909 S UNION AVE 627 W 68TH ST 7106 S NORMAL BLVD 7009 S HALSTED ST 7249 S CARPENTER ST 7112 S NORMAL BLVD 7249 S CARPENTER ST 7117 W 73RD ST 7117 W 73RD ST 71027 S PRINCETON AVE 7331 S HARVARD AVE 6916 S LOOMIS BLVD 7420 S VINCENNES AVE 6913 S RACINE AVE 7232 S HALSTED ST 7217 S YALE AVE 6933 S ELIZABETH ST 7441 S STEWART AVE 6824 S PEORIA ST 7415 STEWART AVE 6824 S PEORIA ST 7415 S RORMAL BLVD 637 W 69TH ST 7513 S RHODES AVE 7532 S EMERALD AVE 7132 S RACINE AVE 6713 S RORMAL BLVD 673 W 69TH ST 7513 S RHODES AVE 7512 S RACINE AVE 641 W 69TH ST 6717 S SANGAMON ST 7427 S PARNELL AVE | Owned by City | C1-2 RT-4 RT-4 RT-4 RT-4 RT-4 RT-4 RT-4 RT-4 | 6 WEST ENGLEWOOD 6 GREATER GRAND CROSSING 6 ENGLEWOOD 6 GREATER GRAND CROSSING 6 GREATER GRAND CROSSING 6 GREATER GRAND CROSSING 6 GREATER GRAND CROSSING 6 ENGLEWOOD 6 GREATER GRAND CROSSING 6 WEST ENGLEWOOD 6 GREATER GRAND CROSSING 6 ENGLEWOOD 6 GREATER GRAND CROSSING 6 ENGLEWOOD 6 GREATER GRAND CROSSING 6 ENGLEWOOD | Unverified Partially Verified Unverified Unverified Unverified Partially Verified Partially Verified Partially Verified Partially Verified Unverified Partially Verified Unverified | | |
| 20-21-328-031-0000 20-21-319-010-0000 20-21-319-010-0000 20-21-315-005-0000 20-21-315-005-0000 20-21-302-020-0000 20-21-321-004-0000 20-29-211-018-0000 20-29-211-018-0000 20-29-211-018-0000 20-29-208-041-0000 20-28-208-018-0000 20-28-218-018-0000 20-28-218-019-0000 20-28-217-007-0000 20-28-215-019-0000 20-28-215-036-0000 20-28-215-036-0000 20-28-211-003-0000 20-28-211-003-0000 20-28-211-003-0000 20-28-211-003-0000 20-28-211-003-0000 20-28-211-003-0000 20-28-211-003-0000 20-28-213-003-0000 20-28-213-003-0000 20-28-300-025-0000 20-28-300-025-0000 20-28-300-025-0000 20-28-113-025-0000 20-28-113-025-0000 20-28-113-025-0000 20-28-310-030-0000 20-28-310-030-0000 20-28-310-030-0000 20-28-310-030-0000 20-28-310-030-0000 20-28-310-030-0000 20-28-310-030-0000 20-28-310-030-0000 20-28-310-030-0000 20-28-310-030-0000 20-28-313-030-0000 20-28-313-030-0000 20-28-123-008-0000 20-28-123-008-0000 20-28-123-008-0000 20-28-123-008-0000 20-28-123-008-0000 20-28-123-008-0000 | 7036 S STEWART AVE 6903 S PARNELL AVE 7034 S WENTWORTH AVE 6909 S UNION AVE 627 W 68TH ST 7106 S NORMAL BLVD 7009 S HALSTED ST 7249 S CARPENTER ST 7018 S MORGAN ST 7412 S NORMAL AVE 7248 S MAY ST 117 W 73RD ST 7027 S PRINCETON AVE 7331 S HARVARD AVE 6916 S LOOMIS BLVD 7420 S VINCENNES AVE 6913 S RACINE AVE 7232 S HALSTED ST 7217 S YALE AVE 6933 S ELIZABETH ST 7441 S STEWART AVE 6824 S PEORIA ST 6829 S HARVARD AVE 7213 S NORMAL BLVD 6737 S SELIZABETH ST 7441 S STEWART AVE 6824 S PEORIA ST 6824 S PEORIA ST 6829 S HARVARD AVE 7213 S NORMAL BLVD 637 W 69TH ST 7513 S RHODES AVE 7532 S EMERALD AVE 7532 S EMERALD AVE 7122 S RACINE AVE 641 W 69TH ST 7513 S SANGAMON ST 7427 S SANGAMON ST 7427 S SANGAMON ST 7427 S PARNELL AVE 337 W 70TH ST | Owned by City | C1-2 RT-4 RT-4 RT-4 RT-4 RT-4 RT-4 RT-4 RS-3 RS-3 RS-3 RS-3 RS-3 RS-3 RS-3 RT-4 RT-4 RT-4 RT-4 RS-3 RT-4 RT-4 RT-4 RS-3 RT-4 RT-4 RT-4 RT-4 RT-4 RT-4 RT-4 RT-4 | 6 WEST ENGLEWOOD 6 GREATER GRAND CROSSING 6 ENGLEWOOD 6 GREATER GRAND CROSSING 6 GREATER GRAND CROSSING 6 GREATER GRAND CROSSING 6 GREATER GRAND CROSSING 6 ENGLEWOOD 6 ENGLEWOOD 6 GREATER GRAND CROSSING 6 ENGLEWOOD 6 GREATER GRAND CROSSING 6 ENGLEWOOD 6 ENGLEWOOD 6 ENGLEWOOD 6 ENGLEWOOD 6 ENGLEWOOD 6 GREATER GRAND CROSSING 6 ENGLEWOOD 6 ENGLEWOOD 6 GREATER GRAND CROSSING | Unverified Partially Verified Unverified Unverified Unverified Partially Verified Partially Verified Partially Verified Partially Verified Unverified Partially Verified Unverified Partially Verified Unverified Partially Verified Unverified | | |

| 20-29-215-035-0000 20-20-321-019-0000 | | | | | | |
|---------------------------------------------------------------------------------------------------------------------------------------------------------------------------------------------------------------------------------------------------------------------------------------------------------------------------------------------------------------------------------------------------------------------------------------------------------------------------------------------------------------------------------------------------------------------------------------------------------------------------------------------------------------------------------------------------------------------------------------------------------------------------------------------------------------------------------------------------------------------------------------------------------------------------|------------------------------------------------------------------------------------------------------------------------------------------------------------------------------------------------------------------------------------------------------------------------------------------------------------------------------------------------------------------------------------------------------------------------------------------------------------------------------------------------------------------------------------------------------------------------------------------------------------------------------------------------------------------------------|---------------------------------------------------------------------------------------------------------------------------------------------------------------------------------------------------------------------------------------------------------------------------------------------------------------------------------------------------------------------------------------------------------------------------------------------------------------------------------------------------------------------------------------------------------------------------------------------------------------------------------------------------------------------------------------------------------------------------------------------------------------------------------------------------------------------------------------------------------------------------------------------------------------------------------|----------------------------------------------------------------------------------------------------------------------------------------------------------------------------------------------|--------------------------------------------------------------------------------------------------------------------------------------------------------------------------------------------------------------------------------------------------------------------------------------------------------------------------------------------------------------------------------------------------------------------------------------------------------------------------------------------------------------------------------------------------------------------------------------------------------------------------------------------------------------------------------------------------------------------------------------------------------------------------------------------------------------------------------------------------------------------------------------------------------------|---------------------------------------------------------------------------------------------------------------------------------------------------------------------------------------------------------------------------------------------------------------------------------------------------------------------------------------------------------------------------------------------------------------------------------------------------------------------------------------------------------------------------------------------------------------------------------------------------------------------------------------------------------|--------|
| | 7230 S HALSTED ST | Owned by City - | B1-2 | 6 ENGLEWOOD | Partially Verified | |
| | 6947 S ADA ST | Owned by City - | RS-3 | 6 WEST ENGLEWOOD | Unverified | |
| 20-21-325-012-0000 | 7038 S PARNELL AVE | Owned by City - | RT-4 | 6 ENGLEWOOD | Partially Verified | |
| 20-29-109-048-0000 | 1230 W 72ND ST | Owned by City - | RS-2 | 6 WEST ENGLEWOOD | Unverified | |
| 20-28-309-001-0000 | 7603 S UNION AVE | Owned by City - | RS-3 | 6 AUBURN GRESHAM | Partially Verified | |
| 20-21-310-014-0000 | 6836 S PARNELL AVE | Owned by City - | RT-4 | 6 ENGLEWOOD | Partially Verified | |
| 20-29-215-008-0000 | 7221 S GREEN ST | Owned by City - | RS-3 | 6 ENGLEWOOD | Unverified | |
| 20-21-307-019-0000 | 6800 S UNION AVE | Owned by City - | RT-4 | 6 ENGLEWOOD | Unverified | |
| 20-20-323-033-0000 | 6948 S RACINE AVE | Owned by City - | B1-1 | 6 WEST ENGLEWOOD | Partially Verified | |
| 20-21-412-010-0000 | 6931 S HARVARD AVE | Owned by City - | RT-4 | 6 GREATER GRAND CROSSING | Unverified | _ |
| 20-21-310-007-0000 | 6821 S PARNELL AVE | Owned by City - | RT-4 | 6 ENGLEWOOD | Unverified | _ |
| 20-28-123-002-0000 | 7405 S PARNELL AVE | Owned by City - | RS-3 | 6 ENGLEWOOD | Unverified | |
| 20-20-419-012-0000 | 6913 S CARPENTER ST | Owned by City - | RS-3 | 6 ENGLEWOOD | Unverified | |
| 20-22-300-027-0000 | 6736 S WABASH AVE | Owned by City - | RS-3 | 6 GREATER GRAND CROSSING | Unverified | _ |
| 20-21-422-002-0000 | 7003 S YALE AVE | Owned by City - | RT-4 | 6 GREATER GRAND CROSSING | Partially Verified | |
| 20-20-407-019-0000 | 841 W 68TH ST | Owned by City - | RS-3 | 6 ENGLEWOOD | Partially Verified | |
| 20-21-314-005-0000 | 6856 S EMERALD AVE | Owned by City - | B3-2 | 6 ENGLEWOOD | Partially Verified | |
| 20-21-326-001-0000 | 7003 S PARNELL AVE | | RT-4 | 6 ENGLEWOOD | Partially Verified | |
| 20-21-411-003-0000 | 6913 S STEWART AVE | Owned by City - Owned by City - | RT-4 | 6 ENGLEWOOD | Partially Verified | |
| 20-21-411-003-0000 | 6942 S LOOMIS BLVD | | RS-3 | 6 WEST ENGLEWOOD | Partially Verified | |
| 20-22-312-029-0000 | 19 E 69TH ST | Owned by City - Owned by City - | RS-3 | 6 GREATER GRAND CROSSING | Unverified | |
| 20-28-306-025-0000 | 7538 S STEWART AVE | Owned by City - | RT-4 | 6 GREATER GRAND CROSSING | Unverified | |
| 20-29-109-034-0000 | 1264 W 72ND ST | Owned by City - | RS-2 | 6 WEST ENGLEWOOD | Unverified | |
| 20-21-414-022-0000 | 6924 S WENTWORTH AVE | Owned by City - | PD 137 | 6 GREATER GRAND CROSSING | Partially Verified | |
| 20-21-316-028-0000 | 6938 S WALLACE ST | Owned by City - | RS-3 | 6 ENGLEWOOD | Unverified | |
| 20-29-202-043-0000 | 7150 S CARPENTER ST | Owned by City - | RS-3 | 6 ENGLEWOOD | Partially Verified | |
| 20-28-109-009-0000 | 7225 S EMERALD AVE | Owned by City - | RS-3 | 6 ENGLEWOOD | Unverified | |
| 20-20-321-021-0000 | 6951 S ADA ST | Owned by City - | RS-3 | 6 WEST ENGLEWOOD | Unverified | |
| 20-21-315-008-0000 | 6915 S UNION AVE | Owned by City - | RS-3 | 6 ENGLEWOOD | Unverified | |
| 20-22-306-037-0000 | 6846 S WABASH AVE | Owned by City - | RS-3 | 6 GREATER GRAND CROSSING | Partially Verified | |
| 20-22-308-037-0000 | 6818 S PARNELL AVE | Owned by City - | RT-4 | 6 ENGLEWOOD | Partially Verified | - |
| 20-29-119-006-0000 | 1267 W 72ND PL | Owned by City - | RS-2 | 6 WEST ENGLEWOOD | Unverified | |
| | | | | | Unverified | |
| 20-21-314-013-0000 20-28-108-011-0000 | 6935 S EMERALD AVE 7227 S HALSTED ST | Owned by City - Owned by City - | RS-3 B1-2 | 6 ENGLEWOOD 6 ENGLEWOOD | Unverified | - |
| | 6960 S ST LAWRENCE AVE | | | | | - |
| 20-22-416-019-0000 | 7251 S CARPENTER ST | Owned by City - | M1-2 | 6 GREATER GRAND CROSSING 6 ENGLEWOOD | Partially Verified Unverified | - |
| 20-29-211-019-0000 | | Owned by City - Owned by City - | RS-3 RT-4 | 6 GREATER GRAND CROSSING | Partially Verified | - |
| 20-21-424-007-0000 | 7000 S VINCENNES AVE | | RT-4 | | | - |
| 20-21-328-019-0000 | 7055 S EGGLESTON AVE | Owned by City - | | 6 ENGLEWOOD | Unverified | - |
| 20-21-408-039-0000 | 6854 S LAFAYETTE AVE | Owned by City - | C1-2 | 6 GREATER GRAND CROSSING | Partially Verified | - |
| 20-21-414-024-0000 | 6936 S WENTWORTH AVE | Owned by City - | C1-2 | 6 GREATER GRAND CROSSING | Partially Verified | - |
| 20-20-407-045-0000 | 6758 S HALSTED ST | Owned by City - | B3-2 | 6 ENGLEWOOD | Unverified | - |
| 20-28-208-012-0000 | 7243 S STEWART AVE | Owned by City - | RT-4 | 6 GREATER GRAND CROSSING | Unverified | - |
| 20-21-327-023-0000 | 7014 S EGGLESTON AVE | Owned by City - | RT-4 | 6 ENGLEWOOD | Unverified | - |
| 20-29-211-021-0000 | 7255 S CARPENTER ST | Owned by City - | RS-3 | 6 ENGLEWOOD | Unverified | - |
| 20-21-319-009-0000 | 6933 S NORMAL BLVD | Owned by City - | RT-4 | 6 ENGLEWOOD | Partially Verified | - |
| 20-21-413-033-0000 | 6920 S PRINCETON AVE | Owned by City - | PD 137 | 6 GREATER GRAND CROSSING | Unverified | - |
| 20-28-108-008-0000 | 7221 S HALSTED ST | Owned by City - | B1-2 | 6 ENGLEWOOD | Unverified | - |
| 20-21-310-016-0000 | 6810 S PARNELL AVE | Owned by City - | RT-4 RS-3 | 6 ENGLEWOOD 6 ENGLEWOOD | Unverified Unverified | - |
| 20-20-417-010-0000 | 6923 S MAY ST | Owned by City - | | | | - |
| 20-20-226-045-0000 20-20-406-038-0000 | 1032 W MARQUETTE RD 6740 S PEORIA ST | Owned by City - Owned by City - | RS-3 RS-3 | 6 ENGLEWOOD | Unverified | - |
| | | | | 6 ENGLEWOOD | Partially Verified | - |
| 20-29-214-038-0000 | 7236 S GREEN ST | Owned by City - | RS-3 | 6 ENGLEWOOD | Unverified | - |
| 20-28-108-017-0000 | 7247 S HALSTED ST | Owned by City - | B1-2 | 6 ENGLEWOOD | Unverified | - |
| 20-28-100-034-0000 | 7144 S EMERALD AVE | Owned by City - | RS-3 | 6 ENGLEWOOD | Partially Verified | - |
| 20-20-431-003-0000 | 7007 S GREEN ST | Owned by City - | RT-4 | 6 ENGLEWOOD | Unverified | - |
| 20-21-422-004-0000 | 7005 S YALE AVE | Owned by City - | RT-4 | 6 GREATER GRAND CROSSING | Partially Verified | - |
| 25-03-214-006-0000 | 617 E 88TH PL | Owned by City - | RS-2 | 6 CHATHAM | Unverified | - |
| 20-29-215-040-0000 | 7246 S HALSTED ST | Owned by City - | B1-2 | 6 ENGLEWOOD | Unverified | - |
| 20-21-321-005-0000 | 7011 S HALSTED ST | Owned by City - | B1-2 | 6 ENGLEWOOD | Partially Verified | - |
| 20-21-420-010-0000 | 335 W 70TH ST | Owned by City - | M1-2 | 6 GREATER GRAND CROSSING | Partially Verified | - |
| 20-29-207-021-0000 | 7153 S GREEN ST | Owned by City - | RS-3 | 6 ENGLEWOOD | Partially Verified | - |
| 20-29-215-026-0000 | 7204 S HALSTED ST | Owned by City - | B1-2 | 6 ENGLEWOOD | Unverified | - |
| 20-20-417-034-0000 | 6930 S ABERDEEN ST 7427 S LANGLEY AVE | Owned by City - | RS-3 | 6 ENGLEWOOD | Unverified | - |
| 20-27-230-011-0000 | | Owned by City - | RS-3 RT-4 | 6 GREATER GRAND CROSSING | Partially Verified | - |
| 20-28-105-002-0000 | 7111 S PARNELL AVE | Owned by City - | | 6 ENGLEWOOD 6 ENGLEWOOD | Partially Verified Unverified | - |
| 20-21-306-013-0000 20-21-324-036-0000 | 6839 S HALSTED ST 7048 S WALLACE ST | Owned by City - Owned by City - | B1-2 RS-3 | 6 ENGLEWOOD | Partially Verified | - |
| 20-21-324-036-0000 | 7352 S STEWART AVE | Owned by City - | RT-4 | | | - |
| 20-20-321-022-0000 | 6953 S ADA ST | | 171-4 | | | |
| | | | pc o | 6 ENGLEWOOD | Unverified | |
| | 701E C ELIZADETH CT | Owned by City - | RS-3 | 6 WEST ENGLEWOOD | Partially Verified | - - |
| 20-20-331-006-0000 | 7015 S ELIZABETH ST 6915 S MAY ST | Owned by City - | RS-3 | 6 WEST ENGLEWOOD 6 WEST ENGLEWOOD | Partially Verified Unverified | |
| 20-20-331-006-0000 20-20-417-006-0000 | 6915 S MAY ST | Owned by City - Owned by City - | RS-3 RS-3 | 6 WEST ENGLEWOOD 6 WEST ENGLEWOOD 6 ENGLEWOOD | Partially Verified Unverified Unverified | |
| 20-20-331-006-0000 20-20-417-006-0000 20-20-319-040-0000 | 6915 S MAY ST 6942 S LOOMIS BLVD | Owned by City - Owned by City - Owned by City - | RS-3 RS-3 RS-3 | 6 WEST ENGLEWOOD 6 WEST ENGLEWOOD 6 ENGLEWOOD 6 WEST ENGLEWOOD | Partially Verified Unverified Unverified Unverified | |
| 20-20-331-006-0000 20-20-417-006-0000 20-20-319-040-0000 20-21-323-027-0000 | 6915 S MAY ST 6942 S LOOMIS BLVD 7012 S LOWE AVE | Owned by City - Owned by City - Owned by City - Owned by City - | RS-3 RS-3 | 6 WEST ENGLEWOOD 6 WEST ENGLEWOOD 6 ENGLEWOOD 6 WEST ENGLEWOOD 6 ENGLEWOOD | Partially Verified Unverified Unverified Unverified Unverified | |
| 20-20-331-006-0000 20-20-417-006-0000 20-20-319-040-0000 | 6915 S MAY ST 6942 S LOOMIS BLVD 7012 S LOWE AVE 6955 S MAY ST | Owned by City - | RS-3 RS-3 RS-3 RS-3 | 6 WEST ENGLEWOOD 6 WEST ENGLEWOOD 6 ENGLEWOOD 6 WEST ENGLEWOOD | Partially Verified Unverified Unverified Unverified | |
| 20-20-331-006-0000 20-20-417-006-0000 20-20-319-040-0000 20-21-323-027-0000 20-20-417-021-0000 20-21-411-035-0000 | 6915 S MAY ST 6942 S LOOMIS BLVD 7012 S LOWE AVE 6955 S MAY ST 6948 S HARVARD AVE | Owned by City - | RS-3 RS-3 RS-3 RS-3 RS-3 RT-4 | 6 WEST ENGLEWOOD 6 WEST ENGLEWOOD 6 WEST ENGLEWOOD 6 WEST ENGLEWOOD 6 ENGLEWOOD 6 ENGLEWOOD 6 ENGLEWOOD | Partially Verified Unverified Unverified Unverified Unverified Unverified Unverified | |
| 20-20-331-006-0000 20-20-417-006-0000 20-20-319-040-0000 20-21-323-027-0000 20-20-417-021-0000 | 6915 S MAY ST 6942 S LOOMIS BLVD 7012 S LOWE AVE 6955 S MAY ST 6948 S HARVARD AVE 6735 S STEWART AVE | Owned by City - | RS-3 RS-3 RS-3 RS-3 RS-3 RT-4 RT-4 | 6 WEST ENGLEWOOD 6 WEST ENGLEWOOD 6 ENGLEWOOD 6 WEST ENGLEWOOD 6 ENGLEWOOD 6 ENGLEWOOD 6 ENGLEWOOD 6 ENGLEWOOD 6 ENGLEWOOD 6 ENGLEWOOD | Partially Verified Unverified Unverified Unverified Unverified Unverified | |
| 20-20-331-006-0000 20-20-417-006-0000 20-20-319-040-0000 20-21-323-027-0000 20-20-417-021-0000 20-21-411-035-0000 20-21-400-041-0000 20-28-122-003-0000 | 6915 S MAY ST 6942 S LOOMIS BLVD 7012 S LOWE AVE 6955 S MAY ST 6948 S HARVARD AVE 6735 S STEWART AVE 7404 S PARNELL AVE | Owned by City - | RS-3 RS-3 RS-3 RS-3 RS-3 RT-4 RT-4 RS-3 | 6 WEST ENGLEWOOD 6 WEST ENGLEWOOD 6 ENGLEWOOD 6 WEST ENGLEWOOD 6 ENGLEWOOD | Partially Verified Unverified Unverified Unverified Unverified Unverified Unverified Unverified Unverified | |
| 20-20-331-006-0000 20-20-417-006-0000 20-20-319-040-0000 20-21-323-027-0000 20-20-417-021-0000 20-21-411-035-0000 20-21-400-041-0000 20-28-122-003-0000 20-20-323-005-0000 | 6915 S MAY ST 6942 S LOOMIS BLVD 7012 S LOWE AVE 6955 S MAY ST 6948 S HARVARD AVE 6735 S STEWART AVE 7404 S PARNELL AVE 6917 S ELIZABETH ST | Owned by City | RS-3 RS-3 RS-3 RS-3 RS-3 RT-4 RT-4 RS-3 RS-3 | 6 WEST ENGLEWOOD 6 WEST ENGLEWOOD 6 ENGLEWOOD 6 WEST ENGLEWOOD 6 WEST ENGLEWOOD 6 WEST ENGLEWOOD | Partially Verified Unverified Partially Verified | |
| 20-20-331-006-0000 20-20-417-005-0000 20-20-319-040-0000 20-21-323-027-0000 20-20-417-021-0000 20-21-410-355-0000 20-21-410-0010 20-28-122-003-0000 20-27-228-025-0000 20-27-228-025-0000 | 6915 S MAY ST 6942 S LOOMIS BLVD 7012 S LOWE AVE 6955 S MAY ST 6948 S HARVARD AVE 6735 S STEWART AVE 7404 S PARNELL AVE | Owned by City | RS-3 RS-3 RS-3 RS-3 RS-3 RT-4 RT-4 RS-3 | 6 WEST ENGLEWOOD 6 WEST ENGLEWOOD 6 ENGLEWOOD 6 WEST ENGLEWOOD 6 OWEST ENGLEWOOD 6 WEST ENGLEWOOD 6 GREATER GRAND CROSSING | Partially Verified Unverified Unverified Unverified Unverified Unverified Unverified Unverified Unverified | |
| 20-20-331-006-0000 20-20-417-005-0000 20-20-419-040-0000 20-21-323-027-0000 20-20-417-021-0000 20-21-411-035-0000 20-21-400-041-0000 20-28-122-003-0000 20-20-323-005-0000 20-27-228-020-0000 20-21-306-009-0000 | 6915 S MAY ST 6942 S LOOMIS BLVD 7012 S LOWE AVE 6955 S MAY ST 6948 S HARVARD AVE 6735 S STEWART AVE 7404 S PARNELL AVE 6917 S ELIZABETH ST 7406 S CHAMPLAIN AVE 6831 S HALSTED ST | Owned by City - | RS-3 RS-3 RS-3 RS-3 RS-3 RT-4 RT-4 RS-3 RS-3 RS-3 B1-2 | 6 WEST ENGLEWOOD 6 WEST ENGLEWOOD 6 ENGLEWOOD 6 WEST ENGLEWOOD 6 GEGEWOOD 6 WEST ENGLEWOOD 6 GREATER GRAND CROSSING 6 ENGLEWOOD | Partially Verified Unverified Unverified Unverified Unverified Unverified Unverified Unverified Unverified Unverified Partially Verified Unverified Unverified Unverified Unverified Unverified Unverified Unverified | |
| 20-20-331-006-0000 20-20-417-006-0000 20-20-319-040-0000 20-21-323-027-0000 20-21-411-035-0000 20-21-411-035-0000 20-21-400-041-0000 20-28-122-003-0000 20-27-228-020-0000 20-27-228-020-0000 20-28-107-017-0000 | 6915 S MAY ST 6942 S LOOMIS BLVD 7012 S LOWE AVE 6955 S MAY ST 6948 S HARVARD AVE 6735 S STEWART AVE 7404 S PARNELL AVE 6917 S ELIZABETH ST 7406 S CHAMPLAIN AVE 6831 S HALSTED S T 7145 S EGGLESTON AVE | Owned by City | RS-3 RS-3 RS-3 RS-3 RT-4 RT-4 RS-3 RS-3 RS-3 B1-2 RT-4 | 6 WEST ENGLEWOOD 6 WEST ENGLEWOOD 6 ENGLEWOOD 6 WEST ENGLEWOOD 6 ENGLEWOOD 6 ENGLEWOOD 6 ENGLEWOOD 6 ENGLEWOOD 6 ENGLEWOOD 6 WEST ENGLEWOOD 6 WEST ENGLEWOOD 6 GEATER GRAND CROSSING 6 ENGLEWOOD 6 ENGLEWOOD 6 ENGLEWOOD 6 ENGLEWOOD 6 ENGLEWOOD | Partially Verified Unverified Unverified Unverified Unverified Unverified Unverified Unverified Unverified Unverified Partially Verified Unverified Unverified Unverified Unverified Unverified Unverified Unverified Unverified | |
| 20-20-331-006-0000 20-20-417-005-0000 20-20-419-040-0000 20-21-323-027-0000 20-20-417-021-0000 20-21-411-035-0000 20-21-400-041-0000 20-28-122-003-0000 20-20-323-005-0000 20-27-228-020-0000 20-21-306-009-0000 | 6915 S MAY ST 6942 S LOOMIS BLVD 7012 S LOWE AVE 6955 S MAY ST 6948 S HARVARD AVE 6735 S STEWART AVE 7404 S PARNELL AVE 6917 S ELIZABETH ST 7406 S CHAMPLAIN AVE 6831 S HALSTED ST | Owned by City | RS-3 RS-3 RS-3 RS-3 RS-3 RT-4 RT-4 RS-3 RS-3 RS-3 B1-2 | 6 WEST ENGLEWOOD 6 WEST ENGLEWOOD 6 ENGLEWOOD 6 WEST ENGLEWOOD 6 GEGEWOOD 6 WEST ENGLEWOOD 6 GREATER GRAND CROSSING 6 ENGLEWOOD | Partially Verified Unverified Unverified Unverified Unverified Unverified Unverified Unverified Unverified Unverified Partially Verified Unverified Unverified Unverified Unverified Unverified Unverified Unverified | |
| 20-20-331-006-0000 20-20-417-005-0000 20-20-319-040-0000 20-21-323-027-0000 20-20-417-021-0000 20-21-410-35-0000 20-21-400-041-0000 20-28-122-003-0000 20-27-228-020-0000 20-21-306-009-0000 20-21-306-009-0000 20-21-408-038-0000 | 6915 S MAY ST 6942 S LOOMIS BLVD 7012 S LOWE AVE 6955 S MAY ST 6948 S HARVARD AVE 6735 S STEWART AVE 7404 S PARNELL AVE 69317 S ELIZABETH ST 7406 S CHAMPLAIN AVE 6831 S HALSTEO ST 1435 S EGGLESTON AVE 6852 S LAFAYETTE AVE | Owned by City | RS-3 RS-3 RS-3 RS-3 RS-3 RT-4 RT-4 RS-3 RS-3 RS-3 RS-3 RS-3 RS-3 RS-3 | 6 WEST ENGLEWOOD 6 WEST ENGLEWOOD 6 GEATER GRAND CROSSING 6 ENGLEWOOD 6 GREATER GRAND CROSSING 6 ENGLEWOOD 6 GREATER GRAND CROSSING 6 ENGLEWOOD 6 GREATER GRAND CROSSING | Partially Verified Unverified Partially Verified Unverified Unverified Unverified Partially Verified Partially Verified Partially Verified | |
| 20-20-331-006-0000 20-20-417-005-0000 20-20-417-005-0000 20-21-323-027-0000 20-20-417-021-0000 20-21-411-035-0000 20-21-410-035-0000 20-28-122-003-0000 20-20-323-005-0000 20-27-228-020-0000 20-21-306-009-0000 20-28-107-017-0000 20-21-305-0000 20-21-325-006-0000 | 6915 S MAY ST 6942 S LOOMIS BLVD 7012 S LOWE AVE 6955 S MAY ST 6948 S HARVARD AVE 6735 S STEWART AVE 7404 S PARNELL AVE 6917 S ELIZABETH ST 7406 S CHAMPLAIN AVE 6831 S HALSTED ST 7145 S EGGLESTON AVE 6825 S LAFAVETE AVE 7018 S PARNELL AVE | Owned by City | RS-3 RS-3 RS-3 RS-3 RT-4 RT-4 RS-3 RS-3 RS-3 B1-2 RT-4 | 6 WEST ENGLEWOOD 6 WEST ENGLEWOOD 6 ENGLEWOOD 6 WEST ENGLEWOOD 6 WEST ENGLEWOOD 6 GREATER GRAND CROSSING 6 ENGLEWOOD 6 GREATER GRAND CROSSING 6 GREATER GRAND CROSSING 6 GREATER GRAND CROSSING 6 ENGLEWOOD | Partially Verified Unverified Unverified Unverified Unverified Unverified Unverified Unverified Unverified Partially Verified Partially Verified Unverified | |
| 20-20-331-006-0000 20-20-417-006-0000 20-20-319-040-0000 20-21-323-027-0000 20-20-417-021-0000 20-21-411-035-0000 20-21-410-035-0000 20-28-122-003-0000 20-27-228-020-0000 20-27-228-020-0000 20-21-306-009-0000 20-21-306-009-0000 20-21-315-032-0000 20-21-325-006-0000 20-21-325-006-0000 | 6915 S MAY ST 6942 S LOOMIS BLVD 7012 S LOWE AVE 6955 S MAY ST 6948 S HARWARD AVE 6735 S STEWART AVE 7404 S PARNELL AVE 6917 S ELIZABETH ST 7406 S CHAMPLAIN AVE 6831 S HALSTED ST 7145 S EGGLESTON AVE 6852 S LAFAYETTE AVE 7018 S PARNELL AVE 6950 S WALLACE ST | Owned by City | RS-3 RS-3 RS-3 RS-3 RT-4 RT-4 RS-3 RS-3 RS-3 B1-2 RT-4 RS-3 RT-4 RS-3 | 6 WEST ENGLEWOOD 6 WEST ENGLEWOOD 6 WEST ENGLEWOOD 6 GEATER GRAND CROSSING 6 ENGLEWOOD | Partially Verified Unverified Unverified Unverified Unverified Unverified Unverified Unverified Unverified Partially Verified Partially Verified Unverified | |
| 20-20-331-006-0000 20-20-417-005-0000 20-20-319-040-0000 20-21-323-027-0000 20-20-417-021-0000 20-21-410-355-000 20-21-400-041-0000 20-28-122-003-0000 20-21-306-009-0000 20-21-306-009-0000 20-21-308-007-017-0000 20-21-325-006-0000 20-21-325-006-0000 20-21-325-006-0000 20-21-325-006-0000 20-21-31-0000000 20-21-31-0000000000000000000000000000000 | 6915 S MAY ST 6942 S LOOMIS BLVD 7012 S LOWE AVE 6955 S MAY ST 6948 S HARVARD AVE 6735 S STEWART AVE 7404 S PARNELL AVE 6917 S ELIZABETH ST 7406 S CHAMPLAIN AVE 6831 S HALSTED ST 7445 S EGGLESTON AVE 6832 S LAFAYETTE AVE 7018 S PARNELL AVE 6950 S WALLACE ST 1005 W 697H ST | Owned by City | RS-3 RS-3 RS-3 RS-3 RS-3 RT-4 RT-4 RS-3 RS-3 RS-3 RS-3 RT-4 RS-3 RT-4 RS-3 RS-3 RS-3 | 6 WEST ENGLEWOOD 6 WEST ENGLEWOOD 6 WEST ENGLEWOOD 6 GEATER GRAND CROSSING 6 ENGLEWOOD 6 GREATER GRAND CROSSING 6 ENGLEWOOD 6 ENGLEWOOD 6 ENGLEWOOD 6 ENGLEWOOD | Partially Verified Unverified Partially Verified Partially Verified Unverified Unverified Unverified Unverified Unverified Unverified Unverified Partially Verified Unverified Unverified Partially Verified Partially Verified | |
| 20-20-331-006-0000 20-20-417-005-0000 20-20-319-040-0000 20-21-323-027-0000 20-20-417-021-0000 20-21-410-031-0000 20-21-400-041-0000 20-28-122-003-0000 20-21-306-009-0000 20-21-306-009-0000 20-21-306-009-0000 20-21-325-006-0000 20-21-316-032-0000 20-21-325-006-0000 20-21-316-032-0000 20-21-325-006-0000 20-21-324-038-0000 20-21-324-038-0000 20-21-324-038-0000 | 6915 S MAY ST 6942 S LOOMIS BLVD 7012 S LOWE AVE 6955 S MAY ST 6948 S HARVARD AVE 6735 S STEWART AVE 7404 S PARNELL AVE 6917 S ELIZABETH ST 7406 S CHAMPLAIN AVE 6831 S HALSTED ST 7145 S EGGLESTON AVE 6852 S LAFAVETTE AVE 7018 S PARNELL AVE 6950 S WALLACE ST 7008 S WALLACE ST | Owned by City | RS-3 RS-3 RS-3 RS-3 RT-4 RT-4 RS-3 RS-3 B1-2 RT-4 RS-3 RT-4 RS-3 RT-4 RS-3 RS-3 RS-3 RS-3 | 6 WEST ENGLEWOOD 6 WEST ENGLEWOOD 6 WEST ENGLEWOOD 6 GREATER GRAND CROSSING 6 ENGLEWOOD 6 GREATER GRAND CROSSING 6 ENGLEWOOD 6 ENGLEWOOD 6 GREATER GRAND CROSSING 6 ENGLEWOOD | Partially Verified Unverified Unverified Unverified Unverified Unverified Unverified Unverified Unverified Unverified Partially Verified Partially Verified Unverified | |
| 20-20-331-006-0000 20-20-417-006-0000 20-20-319-040-0000 20-21-323-027-0000 20-20-417-021-0000 20-21-411-035-0000 20-21-410-035-0000 20-28-122-003-0000 20-27-228-020-0000 20-27-228-020-0000 20-21-306-009-0000 20-21-306-009-0000 20-21-318-038-0000 20-21-318-032-0000 20-21-318-0338-0000 20-21-314-0338-0000 20-21-314-034-0000 20-21-314-014-0000 20-21-314-014-0000 | 6915 S MAY ST 6942 S LOOMIS BLVD 7012 S LOWE AVE 6955 S MAY ST 6948 S HARWARD AVE 6735 S STEWART AVE 7404 S PARNELL AVE 6917 S ELIZABETH ST 7406 S CHAMPLAIN AVE 6831 S HALSTED ST 7145 S EGGLESTON AVE 6852 S LAFAYETTE AVE 7018 S PARNELL AVE 6950 S WALLACE ST 1005 W 69TH ST 7008 S WALLACE ST 6939 S EMERALD AVE | Owned by City | RS-3 RS-3 RS-3 RS-3 RS-3 RT-4 RT-4 RS-3 RS-3 B1-2 RT-4 RS-3 RT-4 RS-3 RS-3 RT-4 RS-3 RS-3 RS-3 RS-3 RS-3 RS-3 RS-3 RS-3 | 6 WEST ENGLEWOOD 6 WEST ENGLEWOOD 6 WEST ENGLEWOOD 6 GEATER GRAND CROSSING 6 ENGLEWOOD | Partially Verified Unverified Unverified Unverified Unverified Unverified Unverified Unverified Unverified Unverified Partially Verified Partially Verified Unverified | |
| 20-20-331-006-0000 20-20-417-005-0000 20-20-319-040-0000 20-21-323-027-0000 20-20-417-021-0000 20-21-410-35-0000 20-21-400-041-0000 20-28-122-003-0000 20-21-306-009-0000 20-21-306-009-0000 20-21-325-005-0000 20-21-325-005-0000 20-21-325-005-0000 20-21-325-005-0000 20-21-325-005-0000 20-21-324-038-0000 20-21-324-038-0000 20-21-324-038-0000 20-21-324-038-0000 20-21-324-038-0000 20-21-324-038-0000 20-21-324-038-0000 20-21-324-038-0000 20-21-324-038-0000 20-21-324-038-0000 20-21-324-038-0000 20-21-324-038-0000 | 6915 S MAY ST 6942 S LOOMIS BLVD 7012 S LOWE AVE 6955 S MAY ST 6948 S HARVARD AVE 6735 S STEWART AVE 7404 S PARNELL AVE 6917 S ELIZABETH ST 7406 S CHAMPLAIN AVE 6831 S HALSTED ST 7445 S EGGLESTON AVE 6832 S LAFAYETTE AVE 7018 S PARNELL AVE 6950 S WALLACE ST 1005 W 6971 ST 7008 S WALLACE ST 6939 S EMERALD AVE 327 W 701H PL | Owned by City | RS-3 RS-3 RS-3 RS-3 RS-3 RS-3 RT-4 RS-3 RS-3 RS-3 RT-4 RS-3 RT-4 RS-3 RT-4 RS-3 RS-3 RS-3 RS-3 RS-3 RS-3 RS-3 RS-3 | 6 WEST ENGLEWOOD 6 WEST ENGLEWOOD 6 ENGLEWOOD 6 WEST ENGLEWOOD 6 GENGLEWOOD 6 GENGLEWOOD 6 GEATE RGAND CROSSING 6 ENGLEWOOD 6 ENGLEWOOD 6 GREATE GRAND CROSSING 6 ENGLEWOOD | Partially Verified Unverified Partially Verified Partially Verified Partially Verified Partially Verified | |
| 20-20-331-006-0000 20-20-417-006-0000 20-20-319-040-0000 20-21-323-027-0000 20-21-411-035-0000 20-21-410-035-0000 20-21-400-041-0000 20-23-3005-0000 20-27-228-020-0000 20-27-228-020-0000 20-21-306-009-0000 20-21-316-032-0000 20-21-316-032-0000 20-21-314-038-0000 20-21-314-038-0000 20-21-314-038-0000 20-21-314-038-0000 20-21-314-038-0000 20-21-314-014-0000 20-21-314-014-0000 20-21-314-014-0000 20-29-213-007-0000 | 6915 S MAY ST 6942 S LOOMIS BLVD 7012 S LOWE AVE 6955 S MAY ST 6948 S HARVARD AVE 6735 S STEWART AVE 7404 S PARNELL AVE 6917 S ELIZABETH ST 7406 S CHAMPLAIN AVE 6831 S HALSTED ST 7145 S EGGLESTON AVE 6852 S LAFAVETTE AVE 7018 S PARNELL AVE 6950 S WALLACE ST 1005 W 69TH ST 7008 S WALLACE ST 6939 S EMERALD AVE 327 W 70TH PL 7215 S SANGAMON ST | Owned by City | RS-3 RS-3 RS-3 RS-3 RS-3 RS-3 RS-3 RS-3 | 6 WEST ENGLEWOOD 6 WEST ENGLEWOOD 6 GEATER GRAND CROSSING 6 ENGLEWOOD 6 GREATER GRAND CROSSING 6 ENGLEWOOD 6 GREATER GRAND CROSSING 6 GREATER GRAND CROSSING 6 GREATER GRAND CROSSING 6 GREATER GRAND CROSSING 6 ENGLEWOOD | Partially Verified Unverified Unverified Unverified Unverified Unverified Unverified Unverified Unverified Unverified Partially Verified Partially Verified Unverified Partially Verified Unverified Unverified Unverified Unverified | |
| 20-20-331-006-0000 20-20-417-006-0000 20-20-319-040-0000 20-21-323-027-0000 20-20-417-021-0000 20-21-411-035-0000 20-21-410-035-0000 20-28-122-003-0000 20-28-32-005-0000 20-27-228-020-0000 20-21-306-009-0000 20-21-306-009-0000 20-21-316-032-0000 20-21-316-032-0000 20-21-316-032-0000 20-21-314-014-0000 20-21-314-014-0000 20-21-423-011-0000 20-21-423-011-0000 20-20-323-007-0000 20-20-323-007-0000 | 6915 S MAY ST 6942 S LOOMIS BLVD 7012 S LOWE AVE 6955 S MAY ST 6948 S HARVARD AVE 6735 S STEWART AVE 7404 S PARNELL AVE 6917 S ELIZABETH ST 7406 S CHAMPLAIN AVE 6831 S HALSTED ST 7145 S EGGLESTON AVE 6852 S LAFAYETTE AVE 7018 S PARNELL AVE 6950 S WALLACE ST 1005 W 697TH ST 7008 S WALLACE ST 6939 S EMERALD AVE 327 W 70TH PL 7215 S SANGAMON ST 1223 W 697TH ST | Owned by City | RS-3 RS-3 RS-3 RS-3 RS-3 RS-3 RS-3 RS-3 | 6 WEST ENGLEWOOD 6 WEST ENGLEWOOD 6 WEST ENGLEWOOD 6 GEATER GRAND CROSSING 6 ENGLEWOOD | Partially Verified Unverified Partially Verified Unverified | |
| 20-20-331-006-0000 20-20-417-005-0000 20-20-319-040-0000 20-21-323-027-0000 20-20-417-021-0000 20-21-410-35-0000 20-21-400-041-0000 20-28-122-003-0000 20-21-306-009-0000 20-21-306-009-0000 20-21-325-005-0000 20-21-325-005-0000 20-21-325-005-0000 20-21-325-005-0000 20-21-324-010-0000 20-21-324-010-0000 20-21-324-038-0000 20-21-324-038-0000 20-21-324-038-0000 20-21-324-038-0000 20-21-324-038-0000 20-21-324-038-0000 20-21-325-001-0000 20-21-32007-0000 20-22-213-007-0000 20-22-213-007-00000 20-28-200-019-0000 | 6915 S MAY ST 6942 S LOOMIS BLVD 7012 S LOWE AVE 6955 S MAY ST 6948 S HARVARD AVE 6735 S STEWART AVE 7404 S PARNELL AVE 6917 S ELIZABETH ST 7406 S CHAMPLAIN AVE 6831 S HALSTED ST 7145 S EGGLESTON AVE 6832 S LAFAYETTE AVE 7018 S PARNELL AVE 6950 S WALLACE ST 1005 W 69TH ST 7008 S WALLACE ST 1007 W 70TH PL 7215 S SANGAMON ST 1223 W 69TH ST 7158 S HARVARD AVE | Owned by City | RS-3 RS-3 RS-3 RS-3 RS-3 RS-3 RT-4 RS-3 RS-3 RT-4 RS-3 RT-4 RS-3 RS-3 RS-3 RS-3 RS-3 RS-3 RS-3 RS-3 | 6 WEST ENGLEWOOD 6 WEST ENGLEWOOD 6 ENGLEWOOD 6 WEST ENGLEWOOD 6 GEATE RGAND CROSSING 6 ENGLEWOOD 6 ENGLEWOOD 6 ENGLEWOOD 6 ENGLEWOOD 6 ENGLEWOOD 6 GREATER GRAND CROSSING 6 ENGLEWOOD 6 ENGLEWOOD 6 ENGLEWOOD 6 ENGLEWOOD 6 ENGLEWOOD 6 ENGLEWOOD 6 GREATER GRAND CROSSING 6 ENGLEWOOD 6 GREATER GRAND CROSSING 6 ENGLEWOOD 6 OREATER GRAND CROSSING 6 ENGLEWOOD 6 OREATER GRAND CROSSING 6 ENGLEWOOD 6 OREATER GRAND CROSSING 6 WEST ENGLEWOOD 6 WEST ENGLEWOOD 6 WEST ENGLEWOOD 6 OWEST ENGLEWOOD 6 OWEST ENGLEWOOD 6 OWEST ENGLEWOOD | Partially Verified Unverified Partially Verified Unverified | |
| 20-20-331-006-0000 20-20-417-006-0000 20-21-323-027-0000 20-21-323-027-0000 20-21-410-035-0000 20-21-410-035-0000 20-21-400-041-0000 20-23-3005-0000 20-27-228-020-0000 20-27-228-020-0000 20-21-306-009-0000 20-21-316-032-0000 20-21-316-032-0000 20-21-314-038-0000 20-21-314-014-0000 20-21-314-014-0000 20-21-314-014-0000 20-21-314-014-0000 20-21-314-014-0000 20-21-31-007-0000 20-20-323-001-0000 20-28-20-019-0000 20-28-20-019-0000 20-21-30-019-0000 20-21-30-019-0000 20-21-30-019-0000 20-21-30-019-0000 20-21-30-019-0000 20-21-30-019-0000 20-21-30-019-0000 20-21-30-019-0000 | 6915 S MAY ST 6942 S LOOMIS BLVD 7012 S LOWE AVE 6955 S MAY ST 6948 S HARVARD AVE 6735 S STEWART AVE 7404 S PARNELL AVE 6917 S ELIZABETH ST 7406 S CHAMPLAIN AVE 6831 S HALSTED ST 7145 S EGGLESTON AVE 6832 S LAFAVETTE AVE 7018 S PARNELL AVE 6950 S WALLACE ST 1005 W 69TH ST 7008 S WALLACE ST 6939 S EMERALD AVE 327 W 70TH PL 7215 S SANGAMON ST 1223 W 69TH ST 7158 S HARVARD AVE 6824 S PARNELL AVE | Owned by City | RS-3 RS-3 RS-3 RS-3 RS-3 RS-3 RS-3 RS-3 | 6 WEST ENGLEWOOD 6 WEST ENGLEWOOD 6 WEST ENGLEWOOD 6 GRATER GRAND CROSSING 6 ENGLEWOOD 6 GREATER GRAND CROSSING 6 ENGLEWOOD 6 GREATER GRAND CROSSING | Partially Verified Unverified Partially Verified Unverified Partially Verified Unverified | |
| 20-20-331-006-0000 20-20-417-006-0000 20-20-319-040-0000 20-21-323-027-0000 20-21-411-035-0000 20-21-411-035-0000 20-21-410-031-0000 20-28-122-003-0000 20-27-228-020-0000 20-27-228-020-0000 20-21-306-009-0000 20-21-306-009-0000 20-21-316-032-0000 20-21-325-006-0000 20-21-316-032-0000 20-21-314-014-0000 20-21-324-038-0000 20-21-324-038-0000 20-21-324-038-0000 20-21-323-001-0000 20-22-33-001-0000 20-28-200-019-0000 20-28-200-019-0000 20-28-200-019-0000 20-29-215-042-0000 | 6915 S MAY ST 6942 S LOOMIS BLVD 7012 S LOWE AVE 6955 S MAY ST 6948 S HARVARD AVE 6735 S STEWART AVE 7404 S PARNELL AVE 6917 S ELIZABETH ST 7406 S CHAMPLAIN AVE 6831 S HALISTED ST 7145 S EGGIESTON AVE 6832 S LAFAYETTE AVE 7018 S PARNELL AVE 6950 S WALLACE ST 1005 W 69TH ST 7008 S WALLACE ST 6939 S EMERALD AVE 327 W 70TH PL 7215 S SANGAMON ST 1223 W 69TH ST 7158 S HARVARD AVE 6824 S PARNELL AVE 7250 S HALISTED ST | Owned by City | RS-3 RS-3 RS-3 RS-3 RS-3 RS-3 RS-3 RS-3 | 6 WEST ENGLEWOOD 6 WEST ENGLEWOOD 6 WEST ENGLEWOOD 6 GENGLEWOOD 6 GENGLEWOOD 6 GENGLEWOOD 6 ENGLEWOOD 6 GENGLEWOOD 6 GENGLEWOOD 6 OF ENGLEWOOD 6 OF ENGLEWOOD 6 OF ENGLEWOOD 6 OF ENGLEWOOD 6 ENGLEWOOD 6 ENGLEWOOD 6 ENGLEWOOD 6 ENGLEWOOD 6 GENGLEWOOD 6 GENGLEWOOD 6 GENGLEWOOD 6 GENGLEWOOD 6 ENGLEWOOD 6 ENGLEWOOD 6 ENGLEWOOD | Partially Verified Unverified | |
| 20-20-331-006-0000 20-20-417-005-0000 20-20-319-040-0000 20-21-323-027-0000 20-20-417-021-0000 20-21-410-35-0000 20-21-400-041-0000 20-28-122-003-0000 20-21-306-009-0000 20-21-306-009-0000 20-21-325-005-0000 20-21-325-005-0000 20-21-325-005-0000 20-21-325-005-0000 20-21-325-005-0000 20-21-325-005-0000 20-21-325-005-0000 20-21-324-010-0000 20-21-324-010-0000 20-21-324-010-0000 20-21-325-005-0000 20-21-309-010-0000 20-21-309-010-0000 20-21-309-010-0000 20-21-309-010-0000 20-22-15-042-0000 20-22-15-042-0000 | 6915 S MAY ST 6942 S LOOMIS BLVD 7012 S LOWE AVE 6955 S MAY ST 6948 S HARVARD AVE 6735 S STEWART AVE 7404 S PARNELL AVE 6917 S ELIZABETH ST 7406 S CHAMPLAIN AVE 6831 S HALSTED ST 7145 S EGGLESTON AVE 6832 S LAFAYETTE AVE 7018 S PARNELL AVE 6950 S WALLACE ST 1005 W 697H ST 7008 S WALLACE ST 1005 W 697H ST 7008 S WALLACE ST 1023 W 907H ST 7158 S HARVARD AVE 6824 S PARNELL AVE 6824 S PARNELL AVE 7518 S HARVARD AVE 6824 S PARNELL AVE 7525 S HARVARD AVE 6824 S PARNELL AVE 7525 S HALSTED ST 7129 S EGGLESTON AVE | Owned by City | RS-3 RS-3 RS-3 RS-3 RS-3 RS-3 RS-3 RS-3 | 6 WEST ENGLEWOOD 6 WEST ENGLEWOOD 6 GREATE GRAND CROSSING 6 ENGLEWOOD 6 GREATE GRAND CROSSING 6 ENGLEWOOD 6 GREATER GRAND CROSSING 6 ENGLEWOOD 6 ENGLEWOOD 6 ENGLEWOOD 6 ENGLEWOOD 6 ENGLEWOOD | Partially Verified Unverified | |
| 20-20-331-006-0000 20-20-417-006-0000 20-20-319-040-0000 20-21-323-027-0000 20-20-417-021-0000 20-21-410-035-0000 20-21-410-035-0000 20-21-400-041-0000 20-23-3005-0000 20-27-228-020-0000 20-21-336-009-0000 20-21-408-038-0000 20-21-408-038-0000 20-21-316-032-0000 20-21-314-010-0000 20-21-314-010-0000 20-21-314-010-0000 20-21-314-010-0000 20-21-310-010-0000 20-21-310-010-0000 20-21-310-010-0000 20-21-310-010-0000 20-21-310-010-0000 20-21-310-010-0000 20-21-310-010-0000 20-21-310-010-0000 20-21-310-010-0000 20-21-310-010-0000 20-21-310-010-0000 20-21-310-010-0000 20-28-210-010-0000 20-28-107-009-0000 20-28-107-009-0000 20-28-110-012-0000 | 6915 S MAY ST 6942 S LOOMIS BLVD 7012 S LOWE AVE 6955 S MAY ST 6948 S HARVARD AVE 6735 S STEWART AVE 7404 S PARNELL AVE 6917 S ELIZABETH ST 7406 S CHAMPLAIN AVE 6831 S HALSTED ST 7145 S EGGLESTON AVE 6832 S LARAVETTE AVE 7018 S PARNELL AVE 6950 S WALLACE ST 1005 W 697H ST 7008 S WALLACE ST 6939 S EMERALD AVE 327 W 707H PL 7215 S SANGAMON ST 1223 W 697H ST 7258 S HARVARD AVE 6824 S PARNELL AVE 7250 S HALSTED ST 729 S 6GGLESTON AVE 6824 S PARNELL AVE 7250 S HALSTED ST 729 S 6GGLESTON AVE | Owned by City | RS-3 RS-3 RS-3 RS-3 RS-3 RS-3 RS-3 RS-3 | 6 WEST ENGLEWOOD 6 WEST ENGLEWOOD 6 GEATER GRAND CROSSING 6 ENGLEWOOD 6 GREATER GRAND CROSSING 6 ENGLEWOOD 6 GREATER GRAND CROSSING 6 GREATER GRAND CROSSING 6 ENGLEWOOD 6 ENGLEWOOD 6 GREATER GRAND CROSSING 6 GREATER GRAND CROSSING 6 GREATER GRAND CROSSING 6 ENGLEWOOD 6 GREATER GRAND CROSSING 6 ENGLEWOOD | Partially Verified Unverified Partially Verified Unverified | |
| 20-20-331-006-0000 20-20-417-006-0000 20-20-319-040-0000 20-21-323-027-0000 20-21-411-035-0000 20-21-411-035-0000 20-21-410-031-0000 20-21-400-041-0000 20-28-122-003-0000 20-27-228-020-0000 20-27-228-020-0000 20-21-306-009-0000 20-21-306-009-0000 20-21-306-009-0000 20-21-316-032-0000 20-21-325-006-0000 20-21-325-001-0000 20-21-324-038-0000 20-21-324-038-0000 20-21-324-038-0000 20-21-324-038-0000 20-21-324-038-0000 20-21-325-001-0000 20-28-210-10000 20-28-210-10000 20-28-110-012-0000 20-28-110-012-0000 20-28-110-012-0000 20-28-110-012-0000 20-28-110-012-0000 20-28-110-012-0000 20-28-112-012-0000 20-28-112-012-0000 | 6915 S MAY ST 6942 S LOOMIS BLVD 7012 S LOWE AVE 6955 S MAY ST 6948 S HARVARD AVE 6955 S MAY ST 6948 S HARVARD AVE 6913 S ELIZABETH ST 7404 S PARNELL AVE 6931 S ELIZABETH ST 7406 S CHAMPLAIN AVE 6831 S HALSTED ST 7455 E 6GGLESTON AVE 6832 S LAFAYETTE AVE 7018 S PARNELL AVE 6950 S WALLACE ST 1005 W 69TH ST 7008 S WALLACE ST 6939 S EMERALD AVE 327 W 70TH PL 7215 S SANGAMON ST 1223 W 69TH ST 7158 S HARVARD AVE 6824 S PARNELL AVE 7250 S HALSTED ST 7129 S EGGLESTON AVE 7244 S PARNELL AVE 7245 S UNION AVE 7444 S PARNELL AVE | Owned by City | RS-3 RS-3 RS-3 RS-3 RS-3 RS-3 RS-3 RS-3 | 6 WEST ENGLEWOOD 6 WEST ENGLEWOOD 6 WEST ENGLEWOOD 6 GENGLEWOOD 6 GENGLEWOOD 6 GENGLEWOOD 6 ENGLEWOOD | Partially Verified Unverified | |
| 20-20-331-006-0000 20-20-417-005-0000 20-20-319-040-0000 20-21-323-027-0000 20-20-417-021-0000 20-21-410-35-0000 20-21-400-041-0000 20-28-122-003-0000 20-21-306-009-0000 20-21-306-009-0000 20-21-306-009-0000 20-21-325-005-0000 20-21-326-009-0000 20-21-326-009-0000 20-21-326-009-0000 20-21-326-009-0000 20-21-326-009-0000 20-21-326-009-0000 20-21-326-009-0000 20-21-326-009-0000 20-21-326-009-0000 20-21-326-009-0000 20-21-309-010-0000 20-28-200-019-0000 20-28-10-010-0000 20-28-110-012-0000 20-28-110-012-0000 20-28-110-012-0000 20-28-110-012-0000 20-28-110-012-0000 20-28-110-012-0000 20-28-110-012-0000 20-38-110-012-0000 20-38-110-013-0000 | 6915 S MAY ST 6942 S LOOMIS BLVD 7012 S LOWE AVE 6955 S MAY ST 6948 S HARVARD AVE 6735 S STEWART AVE 7404 S PARNELL AVE 6917 S ELIZABETH ST 7406 S CHAMPLAIN AVE 6831 S HALSTED ST 7145 S EGGLESTON AVE 6832 S LAFAYETTE AVE 7018 S PARNELL AVE 6950 S WALLACE ST 1005 W 6971 ST 7008 S WALLACE ST 6939 S EMERALD AVE 327 W 70TH PL 7215 S SANGAMON ST 1223 W 6971 ST 7158 S HARVARD AVE 6824 S PARNELL AVE 7225 S HALSTED ST 7129 S EGGLESTON AVE 7235 S UNION AVE 7235 S UNION AVE 7234 S PARNELL AVE 7235 S S UNION AVE 7244 S PARRELL AVE 7235 S S UNION AVE 7244 S PARRELL AVE 7292 S STATE ST | Owned by City | RS-3 RS-3 RS-3 RS-3 RS-3 RS-3 RS-3 RS-3 | 6 WEST ENGLEWOOD 6 WEST ENGLEWOOD 6 GREATE GRAND CROSSING 6 ENGLEWOOD 6 GREATER GRAND CROSSING 6 ENGLEWOOD 6 GREATER GRAND CROSSING 6 ENGLEWOOD 6 GREATER GRAND CROSSING 6 ENGLEWOOD 6 OKEATER GRAND CROSSING 6 ENGLEWOOD | Partially Verified Unverified | |
| 20-20-331-006-0000 20-20-417-006-0000 20-20-319-040-0000 20-21-323-027-0000 20-20-417-021-0000 20-21-410-035-0000 20-21-410-035-0000 20-21-400-041-0000 20-23-3005-0000 20-27-228-020-0000 20-21-306-009-0000 20-21-306-009-0000 20-21-408-038-0000 20-21-316-032-0000 20-21-314-010-0000 20-21-314-010-0000 20-21-314-010-0000 20-21-314-010-0000 20-21-314-010-0000 20-21-314-010-0000 20-21-314-010-0000 20-21-314-010-0000 20-28-200-019-0000 20-28-200-019-0000 20-28-215-042-0000 20-28-112-013-0000 20-28-112-013-0000 20-28-112-013-0000 20-28-112-013-0000 20-28-112-013-0000 20-28-110-012-0000 20-28-110-012-0000 20-28-110-012-0000 20-28-110-012-0000 20-28-110-012-0000 20-28-110-012-0000 20-28-110-012-0000 20-28-110-012-0000 20-28-110-012-0000 20-28-110-012-0000 20-28-110-012-0000 20-28-110-012-0000 20-28-110-012-0000 20-28-110-012-0000 20-28-110-012-0000 20-28-110-012-0000 20-28-110-012-0000 | 6915 S MAY ST 6942 S LOOMIS BLVD 7012 S LOWE AVE 6955 S MAY ST 6948 S HARVARD AVE 6735 S STEWART AVE 7404 S PARNELL AVE 6917 S ELIZABETH ST 7406 S CHAMPLAIN AVE 6831 S HALSTED ST 7145 S EGGLESTON AVE 6832 S LARAVETTE AVE 7018 S PARNELL AVE 6950 S WALLACE ST 1005 W 69TH ST 7008 S WALLACE ST 6939 S EMERALD AVE 327 W 70TH PL 7215 S SANGAMON ST 1223 W 69TH ST 7128 S HARVARD AVE 6824 S PARNELL AVE 7250 S HALSTED ST 729 S 6GLESTON AVE 6824 S PARNELL AVE 7250 S HALSTED ST 7293 S STATE ST 72406 S HALSTED ST 7206 S HALSTED ST 7206 S HALSTED ST | Owned by City | RS-3 RS-3 RS-3 RS-3 RS-3 RS-3 RS-3 RS-3 | 6 WEST ENGLEWOOD 6 WEST ENGLEWOOD 6 GEATER GRAND CROSSING 6 ENGLEWOOD 6 GREATER GRAND CROSSING 6 ENGLEWOOD 6 GREATER GRAND CROSSING 6 ENGLEWOOD 6 ENGLEWOOD 6 GREATER GRAND CROSSING 6 ENGLEWOOD 6 CHATHAM 6 ENGLEWOOD | Partially Verified Unverified Partially Verified Unverified | |
| 20-20-331-006-0000 20-20-417-005-0000 20-20-319-040-0000 20-21-323-027-0000 20-21-411-035-0000 20-21-411-035-0000 20-21-410-031-0000 20-21-400-041-0000 20-28-122-003-0000 20-27-228-020-0000 20-27-228-020-0000 20-21-306-009-0000 20-21-306-009-0000 20-21-306-009-0000 20-21-316-032-0000 20-21-325-005-0000 20-21-316-032-0000 20-21-314-014-0000 20-21-324-038-0000 20-21-324-038-0000 20-21-324-011-0000 20-21-325-001-0000 20-28-107-009-0000 20-28-107-009-0000 20-28-107-009-0000 20-28-110-012-0000 20-28-110-012-0000 20-28-110-012-0000 20-28-110-012-0000 20-28-127-009-0000 20-28-110-012-0000 20-28-127-009-0000 20-29-215-042-0000 20-28-122-013-0000 20-29-215-042-0000 20-29-215-042-0000 20-29-215-042-0000 20-29-215-042-0000 20-29-215-042-0000 20-29-215-042-0000 20-29-215-042-0000 20-29-215-042-0000 20-29-215-042-0000 | 6915 S MAY ST 6942 S LOOMIS BLVD 7012 S LOOWE AVE 6955 S MAY ST 6948 S HARVARD AVE 6955 S MAY ST 6948 S HARVARD AVE 6935 S STEWART AVE 7404 S PARNELL AVE 6931 S ELIZABETH ST 7406 S CHAMPLAIN AVE 6831 S HALSTED ST 7455 E 6GLESTON AVE 6831 S HALSTED ST 705 S WALLACE ST 1005 W 69TH ST 7008 S WALLACE ST 6939 S EMERALD AVE 327 W 70TH PL 7215 S SANGAMON ST 1223 W 69TH ST 7158 S HARVARD AVE 6824 S PARNELL AVE 7235 S HALSTED ST 7129 S EGGLESTON AVE 7235 S UNION AVE 7244 S PARNELL AVE 7235 S STATE ST 7206 S HALSTED ST 71027 S CARPENTER ST | Owned by City | RS-3 RS-3 RS-3 RS-3 RS-3 RS-3 RS-3 RS-3 | 6 WEST ENGLEWOOD 6 WEST ENGLEWOOD 6 GEATER GRAND CROSSING 6 ENGLEWOOD 6 GREATER GRAND CROSSING 6 ENGLEWOOD 6 GREATER GRAND CROSSING 6 ENGLEWOOD 6 GREATER GRAND CROSSING 6 ENGLEWOOD 6 ENGLEWOOD 6 ENGLEWOOD 6 ENGLEWOOD 6 GREATER GRAND CROSSING 6 ENGLEWOOD | Partially Verified Unverified | |
| 20-20-331-006-0000 20-20-417-006-0000 20-20-319-040-0000 20-21-323-027-0000 20-21-410-35-0000 20-21-410-35-0000 20-21-400-041-0000 20-23-3005-0000 20-27-228-020-0000 20-27-228-020-0000 20-21-336-009-0000 20-21-316-032-0000 20-21-316-032-0000 20-21-314-014-0000 20-21-314-014-0000 20-21-314-014-0000 20-21-314-014-0000 20-21-314-014-0000 20-21-314-014-0000 20-21-314-014-0000 20-21-309-010-0000 20-28-210-019-0000 20-28-210-019-0000 20-28-210-019-0000 20-28-210-019-0000 20-28-210-019-0000 20-28-210-019-0000 20-28-210-019-0000 20-28-210-019-0000 20-28-210-019-0000 20-28-210-019-0000 20-28-210-019-0000 20-28-210-019-0000 20-28-210-019-0000 20-28-210-019-0000 20-28-210-019-0000 20-28-210-019-0000 20-28-210-019-0000 20-28-210-019-0000 20-28-210-019-0000 20-28-210-019-0000 20-28-210-019-0000 20-28-210-019-0000 20-28-210-019-0000 | 6915 S MAY ST 6942 S LOOMIS BLVD 7012 S LOWE AVE 6955 S MAY ST 6948 S HARVARD AVE 6955 S MAY ST 6948 S HARVARD AVE 6937 S ELIZABETH ST 7404 S PARNELL AVE 6917 S ELIZABETH ST 7405 C HAMPUAIN AVE 6831 S HALSTED ST 7145 S EGGLESTON AVE 6832 S LAFAYETTE AVE 7018 S PARNELL AVE 6950 S WALLACE ST 1005 W 697H ST 7008 S WALLACE ST 6939 S EMERALD AVE 327 W 70TH PL 7215 S SANGAMON ST 1223 W 697H ST 7158 S HARVARD AVE 6824 S PARNELL AVE 7250 S HALSTED ST 7129 S EGGLESTON AVE 7235 S UNION AVE 7244 S PARNELL AVE 7235 S HALSTED ST 7206 S HALSTED ST 7206 S HALSTED ST 7206 S HALSTED ST 7207 S CARPENTER ST 7206 S HALSTED ST 7207 S CARPENTER ST 7208 S HARVARD AVE | Owned by City | RS-3 RS-3 RS-3 RS-3 RS-3 RS-3 RS-3 RS-3 | 6 WEST ENGLEWOOD 6 WEST ENGLEWOOD 6 GREATER GRAND CROSSING 6 ENGLEWOOD 6 GREATER GRAND CROSSING 6 ENGLEWOOD 6 GREATER GRAND CROSSING 6 ENGLEWOOD | Partially Verified Unverified Partially Verified Unverified | |

| 20-28-226-015-0000 | 7400 S WENTWORTH AVE | Owned by City - | RS-3 | 6 GREATER GRAND CROSSING | Partially Verified | - |
|------------------------------------------|----------------------------------------|---------------------------------|--------------|---------------------------------------------|--------------------------|--------------|
| 20-20-411-034-0000 | 6832 S MORGAN ST | Owned by City - | RS-3 | 6 ENGLEWOOD | Unverified | |
| 20-29-215-039-0000 | 7244 S HALSTED ST | Owned by City - | B1-2 | 6 ENGLEWOOD | Unverified | |
| 20-28-210-024-0000 21-31-224-023-0000 | 7236 S YALE AVE 8106 S BRANDON AVE | Owned by City - | RT-4 RS-3 | 6 GREATER GRAND CROSSING 7 SOUTH CHICAGO | Unverified Unverified | - |
| | | Owned by City - | RS-3 | | | - |
| 21-31-225-007-0000 20-25-104-002-0000 | 2807 E 82ND ST 7128 S RIDGELAND AVE | Owned by City - Owned by City - | RT-4 | 7 SOUTH CHICAGO 7 SOUTH SHORE | Unverified Unverified | |
| 20-25-129-010-0000 | 7347 S BENNETT AVE | Owned by City - | RS-3 | 7 SOUTH SHORE | Unverified | |
| 21-30-403-009-0000 | 2827 E 77TH PL | Owned by City - | RT-4 | 7 SOUTH SHORE | Unverified | |
| 21-30-403-009-0000 | 7935 S MANISTEE AVE | | RT-4 | 7 SOUTH CHICAGO | Verified | 4/15/2017 - |
| 21-30-306-005-0000 | 2715 E 75TH PL | Owned by City - Owned by City - | RT-4 | 7 SOUTH CHICAGO 7 SOUTH SHORE | Partially Verified | 4/13/2017 - |
| 21-30-304-031-0000 | 2605 E 75TH ST | Owned by City - | B3-2 | 7 SOUTH SHORE | Verified | 2/3/2016 - |
| 21-30-311-006-0000 | 7611 S COLFAX AVE | Owned by City - | RT-4 | 7 SOUTH SHORE | Verified | 3/22/2000 - |
| 26-06-102-034-0000 | 8777 S SOUTH CHICAGO AVE | Owned by City - | RS-3 | 7 SOUTH CHICAGO | Verified | 9/17/2002 - |
| 21-31-230-026-0000 | 8208 S HOUSTON AVE | Owned by City - | RS-3 | 7 SOUTH CHICAGO | Unverified | 5/17/2002 - |
| 21-30-117-017-0000 | 2474 E 75TH ST | Owned by City - | B3-2 | 7 SOUTH SHORE | Unverified | |
| 21-31-225-027-0000 | 8239 S BURNHAM AVE | Owned by City - | M1-2 | 7 SOUTH CHICAGO | Unverified | |
| 21-30-407-035-0000 | 2828 E 79TH ST | Owned by City - | B3-2 | 7 SOUTH SHORE | Unverified | |
| 21-30-418-010-0000 | 7870 S SOUTH SHORE DR | Owned by City - | B3-3 | 7 SOUTH CHICAGO | Unverified | |
| 21-30-115-016-0000 | 7414 S PHILLIPS AVE | Owned by City - | RT-4 | 7 SOUTH SHORE | Unverified | |
| 21-31-328-043-0000 | 2618 E 87TH ST | Owned by City - | B3-1 | 7 SOUTH CHICAGO | Unverified | |
| 20-25-218-001-0000 | 7301 S LUELLA AVE | Owned by City - | B1-1 | 7 SOUTH SHORE | Unverified | |
| 21-31-404-002-0000 | 3003 E 83RD ST | Owned by City - | B3-2 | 7 SOUTH CHICAGO | Unverified | |
| 21-32-102-022-0000 | 8256 S BUFFALO AVE | Owned by City - | RS-3 | 7 SOUTH CHICAGO | Unverified | |
| 20-25-404-022-0000 | 7520 S LUELLA AVE | Owned by City - | RS-2 | 7 SOUTH SHORE | Verified | 5/19/1994 - |
| 21-30-200-003-0000 | 2665 E 75TH ST | Owned by City - | PD 571 | 7 SOUTH SHORE | Unverified | 5,15,1554 |
| 21-30-303-009-0000 | 7512 S COLFAX AVE | Owned by City - | B3-2 | 7 SOUTH SHORE | Unverified | |
| 21-31-209-028-0000 | 8016 S ESCANABA AVE | Owned by City - | RS-3 | 7 SOUTH CHICAGO | Unverified | |
| 21-31-211-023-0000 | 3025 E 80TH ST | Owned by City - | RS-3 | 7 SOUTH CHICAGO | Unverified | |
| 21-31-321-043-0000 | 8521 S SAGINAW AVE | Owned by City - | RS-3 | 7 SOUTH CHICAGO | Unverified | |
| 20-25-102-001-0000 | 1701 E 71ST ST | Owned by City - | B3-2 | 7 SOUTH SHORE | Unverified | |
| 21-31-106-042-0000 | 2721 E 79TH ST | Owned by City - | B3-2 | 7 SOUTH CHICAGO | Unverified | |
| 21-30-110-013-0000 | 7345 S PHILLIPS AVE | Owned by City - | RT-4 | 7 SOUTH SHORE | Unverified | |
| 21-30-115-018-0000 | 7416 S PHILLIPS AVE | Owned by City - | RT-4 | 7 SOUTH SHORE | Unverified | |
| 21-30-113-018-0000 | 8614 S COLFAX AVE | | RS-3 | 7 SOUTH CHICAGO | Unverified | |
| 21-32-101-016-0000 | 8240 S BURLEY AVE | Owned by City - Owned by City - | RS-3 | 7 SOUTH CHICAGO | Unverified | |
| | | Owned by City - | RS-3 | | Unverified | - |
| 21-32-102-001-0000 21-32-102-012-0000 | 8233 S BURLEY AVE | | B3-1 | 7 SOUTH CHICAGO | | - |
| | 8259 S BURLEY AVE 8641 S YATES BLVD | Owned by City - | | 7 SOUTH CHICAGO | Unverified | - |
| 21-31-324-016-0000 | | Owned by City Y | | 7 SOUTH CHICAGO | Unverified | 2/2/2012 |
| 21-31-314-020-0000 | 8404 S MANISTEE AVE | Owned by City - | RS-3 | 7 SOUTH CHICAGO | Verified | 2/2/2012 - |
| 21-31-107-001-0000 | 2733 E 79TH ST | Owned by City - | B3-2 | 7 SOUTH CHICAGO | Verified | 6/6/2001 - |
| 21-30-312-046-0000 | 7627 S SAGINAW AVE | Owned by City - | RT-4 | 7 SOUTH SHORE | Verified | 7/30/1992 - |
| 21-31-202-046-0000 | 7926 S EXCHANGE AVE | Owned by City - | C1-2 | 7 SOUTH CHICAGO | Unverified | |
| 21-31-204-011-0000 | 3027 E 79TH ST | Owned by City - | RT-4 | 7 SOUTH CHICAGO | Unverified | |
| 21-31-211-022-0000 | 3023 E 80TH ST | Owned by City - | RS-3 | 7 SOUTH CHICAGO | Unverified | - |
| 21-31-220-013-0000 | 2959 E 81ST PL | Owned by City - | RS-3 | 7 SOUTH CHICAGO | Unverified | - |
| 21-31-225-023-0000 | 8222 S MUSKEGON AVE | Owned by City - | RS-3 | 7 SOUTH CHICAGO | Unverified | - |
| 21-30-400-013-0000 | 7747 S BURNHAM AVE | Owned by City - | RT-4 | 7 SOUTH SHORE | Unverified | - |
| 21-32-103-012-0000 | 8238 S MACKINAW AVE | Owned by City - | RS-3 | 7 SOUTH CHICAGO | Unverified | - |
| 21-31-409-027-0000 | 8420 S MUSKEGON AVE | Owned by City - | RS-3 | 7 SOUTH CHICAGO | Unverified | - |
| 20-25-112-005-0000 | 7231 S STONY ISLAND AVE | Owned by City - | C2-2 | 7 SOUTH SHORE | Verified | 7/28/1993 - |
| 21-30-303-005-0000 | 7515 S KINGSTON AVE | Owned by City - | RT-4 | 7 SOUTH SHORE | Unverified | |
| 21-31-200-016-0000 | 7945 S BURNHAM AVE | Owned by City - | RT-4 | 7 SOUTH CHICAGO | Unverified | |
| 21-30-306-006-0000 | 2719 E 75TH PL | Owned by City - | RT-4 | 7 SOUTH SHORE | Unverified | - |
| 21-30-306-016-0000 | 2716 E 76TH ST | Owned by City - | RT-4 | 7 SOUTH SHORE | Unverified | - |
| 20-25-102-018-0000 | 7124 S RIDGELAND AVE | Owned by City - | RT-4 | 7 SOUTH SHORE | Unverified | - |
| 21-30-316-010-0000 | 2733 E 76TH ST | Owned by City - | RS-2 | 7 SOUTH SHORE | Unverified | - |
| 21-32-103-006-0000 | 8247 S BUFFALO AVE | Owned by City - | RS-3 | 7 SOUTH CHICAGO | Unverified | - |
| 21-31-324-017-0000 | 8643 S YATES BLVD | Owned by City Y | RS-3 | 7 SOUTH CHICAGO | Unverified | - |
| 21-30-303-003-0000 | 2547 E 75TH ST | Owned by City - | B3-2 | 7 SOUTH SHORE | Verified | 8/16/1994 - |
| 20-36-408-012-0000 | 8433 S SOUTH CHICAGO AVE | Owned by City - | M1-2 | 7 SOUTH CHICAGO | Verified | 12/8/1999 - |
| 21-30-122-015-0000 | 2700 E 75TH ST | Owned by City - | B3-3 | 7 SOUTH SHORE | Unverified | - |
| 21-31-203-003-0000 | 7909 S EXCHANGE AVE | Owned by City - | C1-2 | 7 SOUTH CHICAGO | Unverified | - |
| 21-30-407-034-0000 | 2826 E 79TH ST | Owned by City - | B3-2 | 7 SOUTH SHORE | Unverified | - |
| 25-01-433-005-0000 | 2202 E 95TH ST | Owned by City - | RM-6 | 7 SOUTH DEERING | Unverified | - |
| 21-32-102-002-0000 | 8235 S BURLEY AVE | Owned by City - | RS-3 | 7 SOUTH CHICAGO | Unverified | - |
| 20-26-223-023-0000 | 1530 E 74TH ST | Owned by City - | RS-3 | 7 SOUTH SHORE | Partially Verified | 11/14/1989 - |
| 20-25-406-042-0000 | 2301 E 75TH ST | Owned by City - | B3-2 | 7 SOUTH SHORE | Verified | 2/10/2000 - |
| 20-36-408-013-0000 | 8435 S SOUTH CHICAGO AVE | Owned by City - | M1-2 | 7 SOUTH CHICAGO | Verified | 12/8/1999 - |
| 21-31-130-014-0000 | 8230 S BURNHAM AVE | Owned by City - | M1-2 | 7 SOUTH CHICAGO | Unverified | - |
| 21-31-209-027-0000 | 8012 S ESCANABA AVE | Owned by City - | RS-3 | 7 SOUTH CHICAGO | Unverified | - |
| 21-31-217-018-0000 | 8141 S MUSKEGON AVE | Owned by City - | RS-3 | 7 SOUTH CHICAGO | Unverified | - |
| 20-26-222-001-0000 | 1501 E 73RD ST | Owned by City - | RT-4 | 7 SOUTH SHORE | Unverified | - |
| 21-30-327-024-0000 | 2524 E 79TH ST | Owned by City - | B3-2 | 7 SOUTH SHORE | Unverified | - |
| 21-30-410-025-0000 | 2906 E 78TH PL | Owned by City - | RT-4 | 7 SOUTH SHORE | Unverified | = = |
| 21-31-404-005-0000 | 3013 E 83RD ST | Owned by City - | B3-2 | 7 SOUTH CHICAGO | Unverified | - |
| 26-06-105-016-0000 | 8739 S SAGINAW AVE | Owned by City - | RS-3 | 7 SOUTH CHICAGO | Unverified | |
| 20-36-408-014-0000 | 8437 S SOUTH CHICAGO AVE | Owned by City - | M1-2 | 7 SOUTH CHICAGO | Verified | 12/8/1999 - |
| 21-32-101-017-0000 | 8242 S BURLEY AVE | Owned by City - | RS-3 | 7 SOUTH CHICAGO | Unverified | |
| 21-32-101-024-0000 | 8258 S BURLEY AVE | Owned by City - | B3-1 | 7 SOUTH CHICAGO | Unverified | - |
| 20-25-123-002-0000 | 7218 S STONY ISLAND AVE | Owned by City - | C2-2 | 7 SOUTH SHORE | Verified | 2/9/1903 - |
| 21-30-116-001-0000 | 2445 E 74TH ST | Owned by City - | RT-4 | 7 SOUTH SHORE | Verified | 4/18/2008 - |
| 21-30-118-003-0000 | 7419 S KINGSTON AVE | Owned by City - | RT-4 | 7 SOUTH SHORE | Unverified | - |
| 21-30-118-004-0000 | 7421 S KINGSTON AVE | Owned by City - | RT-4 | 7 SOUTH SHORE | Unverified | - |
| 21-31-207-040-0000 | 7901 S SOUTH SHORE DR | Owned by City - | B3-3 | 7 SOUTH CHICAGO | Unverified | - |
| 21-30-312-001-0000 | 7607 S SAGINAW AVE | Owned by City - | RT-4 | 7 SOUTH SHORE | Unverified | - |
| 21-31-212-018-0000 | 3007 E 80TH PL | Owned by City - | RS-3 | 7 SOUTH CHICAGO | Unverified | - |
| 20-25-102-003-0000 | 1711 E 71ST ST | Owned by City - | B3-2 | 7 SOUTH SHORE | Unverified | - |
| 20-25-112-011-0000 | 7245 S STONY ISLAND AVE | Owned by City - | C2-2 | 7 SOUTH SHORE | Unverified | - |
| 25-01-409-028-0000 | 9230 S CLYDE AVE | Owned by City - | RS-2 | 7 CALUMET HEIGHTS | Unverified | - |
| 26-06-320-038-0000 | 2727 E 93RD ST | Owned by City - | RS-3 | 7 CALUMET HEIGHTS | Unverified | - |
| 21-30-408-035-0000 | 2866 E 79TH ST | Owned by City - | B3-2 | 7 SOUTH SHORE | Unverified | - |
| 21-31-321-031-0000 | 8526 S MARQUETTE AVE | Owned by City - | RS-3 | 7 SOUTH CHICAGO | Unverified | - |
| 21-31-204-025-0000 | 3010 E 79TH PL | Owned by City - | RS-3 | 7 SOUTH CHICAGO | Unverified | - |
| 26-06-102-035-0000 | 8783 S SOUTH CHICAGO AVE | Owned by City - | RS-3 | 7 SOUTH CHICAGO | Unverified | - |
| 21-30-316-009-0000 | 2731 E 76TH ST | Owned by City - | RS-2 | 7 SOUTH SHORE | Unverified | - |
| 21-31-231-001-0000 | 8201 S HOUSTON AVE | Owned by City - | RS-3 | 7 SOUTH CHICAGO | Unverified | - |
| 21-31-211-034-0000 | 3016 E 80TH PL | Owned by City - | RS-3 | 7 SOUTH CHICAGO | Unverified | - |
| 26-06-103-019-0000 | 8744 S COLFAX AVE | Owned by City - | RS-3 | 7 SOUTH CHICAGO | Unverified | - |
| 21-31-107-008-0000 | 2759 E 79TH ST | Owned by City - | B3-2 | 7 SOUTH CHICAGO | Unverified | - |
| 26-06-105-003-0000 | 8707 S SAGINAW AVE | Owned by City - | B3-1 | 7 SOUTH CHICAGO | Unverified | - |
| 20 00 103 003 0000 | | | | | | |

| 21-31-106-010-0000 | 2723 E 79TH ST | Owned by City - | B3-2 | 7 SOUTH CHICAGO | Unverified | - |
|------------------------------------------|----------------------------------------------|------------------------------------|---------------|-------------------------------------------|----------------------------------|-------------|
| 21-31-316-029-0000 | 8542 S PHILLIPS AVE | Owned by City - | RS-3 | 7 SOUTH CHICAGO | Unverified | - |
| 21-31-322-007-0000 21-31-107-028-0000 | 8519 S MARQUETTE AVE 7928 S BURNHAM AVE | Owned by City - Owned by City - | RS-3 RT-4 | 7 SOUTH CHICAGO 7 SOUTH CHICAGO | Unverified Partially Verified | |
| 21-31-113-037-0000 | 8038 S MARQUETTE AVE | Owned by City - | RS-3 | 7 SOUTH CHICAGO | Unverified | |
| 25-12-419-034-0000 | 10030 S TORRENCE AVE | Owned by City - | C1-1 | 7 SOUTH DEERING | Unverified | - |
| 21-31-305-013-0000 | 8349 S SAGINAW AVE | Owned by City - | C1-1 | 7 SOUTH CHICAGO | Unverified | - |
| 21-31-212-014-0000 | 2957 E 80TH PL | Owned by City - | RS-3 | 7 SOUTH CHICAGO | Unverified Unverified | - |
| 21-31-106-006-0000 21-30-413-018-0000 | 2719 E 79TH ST 3025 E 78TH ST | Owned by City - Owned by City - | B3-2 POS-1 | 7 SOUTH CHICAGO 7 SOUTH SHORE | Partially Verified | |
| 21-30-121-020-0000 | 2662 E 75TH ST | Owned by City - | B3-3 | 7 SOUTH SHORE | Unverified | - |
| 21-31-106-011-0000 | 2725 E 79TH ST | Owned by City - | B3-2 | 7 SOUTH CHICAGO | Unverified | - |
| 21-30-118-008-0000 | 7408 S COLFAX AVE | Owned by City - | RT-4 | 7 SOUTH SHORE | Unverified | - |
| 21-32-102-023-0000 20-36-402-004-0000 | 8258 S BUFFALO AVE 2143 E 83RD ST | Owned by City - Owned by City - | RS-3 B1-1 | 7 SOUTH CHICAGO 7 SOUTH CHICAGO | Unverified Partially Verified | |
| 26-06-112-043-0000 | 8844 S SAGINAW AVE | Owned by City - | RT-4 | 7 SOUTH CHICAGO | Unverified | - |
| 21-30-410-008-0000 | 2925 E 78TH ST | Owned by City - | RT-4 | 7 SOUTH SHORE | Unverified | - |
| 25-12-419-058-0000 | 10018 S TORRENCE AVE | Owned by City - | C1-1 | 7 SOUTH DEERING | Unverified | - |
| 21-31-106-041-0000 | 2715 E 79TH ST | Owned by City - | B3-2 | 7 SOUTH CHICAGO | Unverified Unverified | - |
| 21-31-305-012-0000 21-31-216-042-0000 | 8347 S SAGINAW AVE 8150 S MUSKEGON AVE | Owned by City - Owned by City - | C1-1 RS-3 | 7 SOUTH CHICAGO 7 SOUTH CHICAGO | Unverified | |
| 25-12-423-007-0000 | 10119 S HOXIE AVE | Owned by City - | RS-2 | 7 SOUTH DEERING | Unverified | _ |
| 21-30-302-001-0000 | 2501 E 75TH ST | Owned by City - | B3-2 | 7 SOUTH SHORE | Unverified | - |
| 21-32-102-016-0000 | 8240 S BUFFALO AVE | Owned by City - | RS-3 | 7 SOUTH CHICAGO | Partially Verified | - |
| 21-31-225-002-0000 21-31-201-002-0000 | 2763 E 82ND ST 2853 E 79TH ST | Owned by City - | RS-3 B3-2 | 7 SOUTH CHICAGO 7 SOUTH CHICAGO | Partially Verified | - |
| 21-32-102-018-0000 | 8248 S BUFFALO AVE | Owned by City - Owned by City - | RS-3 | 7 SOUTH CHICAGO | Unverified Unverified | |
| 21-32-102-015-0000 | 8236 S BUFFALO AVE | Owned by City - | RS-3 | 7 SOUTH CHICAGO | Partially Verified | - |
| 26-06-102-033-0000 | 8767 S SOUTH CHICAGO AVE | Owned by City - | RS-3 | 7 SOUTH CHICAGO | Unverified | - |
| 21-31-220-003-0000 | 8147 S EXCHANGE AVE | Owned by City - | C1-2 | 7 SOUTH CHICAGO | Unverified | - |
| 21-31-218-010-0000 21-31-412-010-0000 | 8117 S ESCANABA AVE | Owned by City - | RS-3 | 7 SOUTH CHICAGO | Unverified | - |
| 21-31-412-010-0000 | 8438 S COMMERCIAL AVE 2711 E 79TH ST | Owned by City - Owned by City - | B3-2 B3-2 | 7 SOUTH CHICAGO 7 SOUTH CHICAGO | Unverified Unverified | |
| 20-25-412-007-0000 | 7619 S PAXTON AVE | Owned by City - | RS-2 | 7 SOUTH SHORE | Unverified | - |
| 21-31-130-023-0000 | 2758 E 83RD ST | Owned by City - | B3-2 | 7 SOUTH CHICAGO | Unverified | - |
| 21-30-306-009-0000 | 7565 S EXCHANGE AVE | Owned by City - | RT-4 | 7 SOUTH SHORE | Unverified | - |
| 21-30-402-032-0000 | 2825 E 77TH ST | Owned by City - | RT-4 | 7 SOUTH SHORE | Unverified | - |
| 21-30-412-001-0000 20-25-102-005-0000 | 2859 E 77TH ST 1715 E 71ST ST | Owned by City - Owned by City - | RT-4 B3-2 | 7 SOUTH SHORE 7 SOUTH SHORE | Unverified Unverified | |
| 21-30-415-024-0000 | 7850 S SOUTH SHORE DR | Owned by City - | RM-5 | 7 SOUTH CHICAGO | Partially Verified | - |
| 21-30-408-037-0000 | 2858 E 79TH ST | Owned by City - | B3-2 | 7 SOUTH SHORE | Unverified | - |
| 20-25-102-002-0000 | 1705 E 71ST ST | Owned by City - | B3-2 | 7 SOUTH SHORE | Unverified | - |
| 21-31-218-004-0000 | 2909 E 81ST ST | Owned by City - | RS-3 | 7 SOUTH CHICAGO | Unverified | - |
| 25-12-419-033-0000 21-31-225-009-0000 | 10028 S TORRENCE AVE 2813 E 82ND ST | Owned by City - Owned by City - | C1-1 RS-3 | 7 SOUTH DEERING 7 SOUTH CHICAGO | Unverified Unverified | - |
| 25-12-419-059-0000 | 10020 S TORRENCE AVE | Owned by City - | C1-1 | 7 SOUTH DEERING | Unverified | |
| 21-30-304-029-0000 | 7539 S COLFAX AVE | Owned by City - | RT-4 | 7 SOUTH SHORE | Unverified | - |
| 21-31-225-008-0000 | 2811 E 82ND ST | Owned by City - | RS-3 | 7 SOUTH CHICAGO | Unverified | - |
| 21-31-106-023-0000 | 7953 S MARQUETTE AVE | Owned by City - | RT-4 | 7 SOUTH CHICAGO | Unverified | - |
| 21-31-115-004-0000 25-12-419-035-0000 | 8013 S MANISTEE AVE 10032 S TORRENCE AVE | Owned by City - Owned by City - | RS-3 C1-1 | 7 SOUTH CHICAGO 7 SOUTH DEERING | Unverified Unverified | |
| 21-31-227-003-0000 | 8209 S ESCANABA AVE | Owned by City - | RS-3 | 7 SOUTH CHICAGO | Unverified | |
| 21-31-107-029-0000 | 7930 S BURNHAM AVE | Owned by City - | RT-4 | 7 SOUTH CHICAGO | Unverified | - |
| 21-31-129-042-0000 | 2718 E 83RD ST | Owned by City - | B3-2 | 7 SOUTH CHICAGO | Partially Verified | - |
| 21-31-305-014-0000 | 8353 S SAGINAW AVE | Owned by City - | C1-1 | 7 SOUTH CHICAGO | Unverified | - |
| 20-36-206-006-0000 21-30-408-038-0000 | 2325 E 79TH ST 2860 E 79TH ST | Owned by City - Owned by City - | B3-2 B3-2 | 7 SOUTH CHICAGO 7 SOUTH SHORE | Unverified Unverified | |
| 25-12-419-032-0000 | 10024 S TORRENCE AVE | Owned by City - | C1-1 | 7 SOUTH DEERING | Unverified | - |
| 21-31-227-031-0000 | 8220 S EXCHANGE AVE | Owned by City - | C1-2 | 7 SOUTH CHICAGO | Unverified | - |
| 21-30-400-020-0000 | 7714 S EXCHANGE AVE | Owned by City - | B3-2 | 7 SOUTH SHORE | Unverified | - |
| 21-30-408-034-0000 20-35-107-015-0000 | 2864 E 79TH ST 8059 S COTTAGE GROVE AVE | Owned by City - Owned by City Y | B3-2 C2-2 | 7 SOUTH SHORE 8 CHATHAM | Unverified | - |
| 20-25-133-012-0000 | 1744 E 75TH ST | Owned by City Y Owned by City - | C1-2 | 8 SOUTH SHORE | Partially Verified Unverified | |
| 20-25-403-004-0000 | 2157 E 75TH ST | Owned by City - | C1-2 | 8 SOUTH SHORE | Unverified | - |
| 20-26-127-017-0000 | 1006 E 75TH ST | Owned by City - | B3-2 | 8 GREATER GRAND CROSSING | Unverified | - |
| 20-26-229-025-0000 | 1524 E 74TH PL | Owned by City - | RS-3 | 8 SOUTH SHORE | Unverified | - |
| 20-26-316-004-0000 20-26-403-023-0000 | 7713 S DOBSON AVE 7520 S DANTE AVE | Owned by City - Owned by City - | RS-3 RS-3 | 8 GREATER GRAND CROSSING 8 SOUTH SHORE | Unverified Unverified | |
| 25-02-303-009-0000 | 9129 S ELLIS AVE | Owned by City - | RS-3 | 8 BURNSIDE | Unverified | - |
| 25-03-407-018-0000 | 704 E 92ND ST | Owned by City - | RS-3 | 8 CHATHAM | Unverified | - |
| 25-11-103-004-0000 | 1109 E 95TH ST | Owned by City - | C1-1 | 8 PULLMAN | Unverified | - |
| 25-11-300-034-0000 25-02-311-042-0000 | 915 E 99TH ST 1022 E 93RD ST | Owned by City - Owned by City - | C3-1 B3-1 | 8 PULLMAN 8 BURNSIDE | Verified Unverified | 4/27/2001 - |
| 25-01-215-024-0000 | 8803 S OGLESBY AVE | Owned by City - | RS-2 | 8 CALUMET HEIGHTS | Unverified | - |
| 25-03-203-043-0000 | 8720 S COTTAGE GROVE AVE | Owned by City - | B3-2 | 8 CHATHAM | Unverified | - |
| 25-02-300-005-0000 | 9113 S COTTAGE GROVE AVE | Owned by City Y | RT-4 | 8 CHATHAM | Partially Verified | |
| 20-26-418-043-0000 | 7746 S ANTHONY AVE | Owned by City - | C3-1 | 8 AVALON PARK | Verified | 2/14/2002 - |
| 20-25-329-034-0000 20-26-303-005-0000 | 1844 E 79TH ST 947 E 75TH ST | Owned by City - Owned by City - | B3-2 C1-2 | 8 SOUTH SHORE 8 GREATER GRAND CROSSING | Unverified Unverified | - |
| 20-26-304-005-0000 | 7519 S ELLIS AVE | Owned by City - | RS-3 | 8 GREATER GRAND CROSSING | Unverified | - |
| 20-26-304-019-0000 | 7514 S DOBSON AVE | Owned by City - | RS-3 | 8 GREATER GRAND CROSSING | Unverified | - |
| 20-26-417-034-0000 | 7752 S AVALON AVE | Owned by City - | RS-3 | 8 AVALON PARK | Unverified | - |
| 20-26-418-016-0000 | 7718 S ANTHONY AVE | Owned by City - | M1-2 | 8 AVALON PARK | Unverified | - |
| 20-26-418-017-0000 25-02-117-047-0000 | 7730 S ANTHONY AVE 9039 S GREENWOOD AVE | Owned by City - Owned by City - | M1-2 RS-3 | 8 AVALON PARK 8 BURNSIDE | Unverified Unverified | - |
| 25-02-117-047-0000 | 9657 S COTTAGE GROVE AVE | Owned by City - | M3-3 | 8 PULLMAN | Unverified | - - |
| 25-11-103-005-0000 | 1113 E 95TH ST | Owned by City - | C1-1 | 8 PULLMAN | Unverified | - |
| 25-02-400-013-0000 | 9137 S WOODLAWN AVE | Owned by City - | RS-3 | 8 BURNSIDE | Unverified | Ē |
| 25-02-414-014-0000 20-25-324-010-0000 | 9325 S AVALON AVE 7827 S STONY ISLAND AVE | Owned by City - Owned by City - | RS-3 C2-2 | 8 BURNSIDE 8 SOUTH SHORE | Unverified Unverified | ÷ . |
| 20-25-324-010-0000 | 8032 S COTTAGE GROVE AVE | Owned by City - | B3-2 | 8 CHATHAM | Unverified | |
| 20-35-118-029-0000 | 8136 S DOBSON AVE | Owned by City - | C1-2 | 8 CHATHAM | Unverified | - |
| 20-36-217-023-0000 | 8112 S CLYDE AVE | Owned by City - | RS-3 | 8 SOUTH CHICAGO | Unverified | - |
| 20-25-133-024-0000 | 1749 E 74TH ST | Owned by City - | RS-3 | 8 SOUTH SHORE | Verified | 1/22/2002 - |
| 20-26-418-042-0000 20-35-123-018-0000 | 7744 S ANTHONY AVE 8220 S ELLIS AVE | Owned by City - Owned by City - | C3-1 RT-4 | 8 AVALON PARK 8 CHATHAM | Unverified | ÷ . |
| 20-35-123-018-0000 | 8224 S ELLIS AVE | Owned by City - | RT-4 | 8 CHATHAM | Unverified Unverified | |
| 20-35-209-029-0000 | 8038 S KIMBARK AVE | Owned by City - | RS-2 | 8 AVALON PARK | Verified | 5/8/2018 - |
| 25-11-100-033-0000 | 9661 S COTTAGE GROVE AVE | Owned by City - | M3-3 | 8 PULLMAN | Unverified | - |
| 25-02-400-003-0000 | 9109 S WOODLAWN AVE | Owned by City - | RS-3 | 8 BURNSIDE | Unverified | - |
| 25-02-414-005-0000 | 1243 E 93RD ST | Owned by City - | RS-3 | 8 BURNSIDE | Unverified | - |
| | | | | | | |

| 20-25-326-035-0000 | 1712 E 79TH ST | Owned by City - | B3-2 | 8 SOUTH SHORE | Unverified | |
|------------------------------------------|------------------------------------------------|------------------------------------|----------------|------------------------------------------------------|----------------------------------|-------------|
| 20-35-112-002-0000 20-26-218-010-0000 | 8007 S DOBSON AVE 7312 S KENWOOD AVE | Owned by City - | RS-3 RS-3 | 8 CHATHAM | Unverified Unverified | - |
| 20-36-315-012-0000 | 8435 S EUCLID AVE | Owned by City - Owned by City - | RS-2 | 8 SOUTH SHORE 8 AVALON PARK | Unverified | - |
| 20-36-329-022-0000 | 8653 S CONSTANCE AVE | Owned by City - | B3-1 | 8 AVALON PARK | Unverified | |
| 20-36-329-024-0000 | 8659 S CONSTANCE AVE | Owned by City - | B3-1 | 8 AVALON PARK | Unverified | _ |
| 20-26-323-102-0000 | 7824 S WOODLAWN AVE | Owned by City - | RT-4 | 8 AVALON PARK | Unverified | |
| 20-26-403-039-0000 | 1420 E 76TH ST | Owned by City - | RS-3 | 8 SOUTH SHORE | Unverified | |
| 20-35-123-036-0000 | 8203 S INGLESIDE AVE | Owned by City - | RT-4 | 8 CHATHAM | Unverified | |
| 25-03-223-029-0000 | 730 E 90TH ST | Owned by City - | RS-3 | 8 CHATHAM | Unverified | |
| 25-02-400-034-0000 | 9138 S AVALON AVE | Owned by City - Owned by City - | RS-3 | 8 BURNSIDE | Unverified | 6/12/1980 - |
| 25-02-411-032-0000 20-25-324-011-0000 | 9242 S HARPER AVE 7829 S STONY ISLAND AVE | Owned by City - Owned by City - | RS-2 C2-2 | 8 CALUMET HEIGHTS 8 SOUTH SHORE | Verified Unverified | 6/12/1980 - |
| 20-26-124-030-0000 | 834 E 75TH ST | Owned by City - | B3-2 | 8 GREATER GRAND CROSSING | Unverified | |
| 20-35-118-030-0000 | 8146 S DOBSON AVE | Owned by City - | C1-2 | 8 CHATHAM | Unverified | _ |
| 20-26-323-082-0000 | 7900 S WOODLAWN AVE | Owned by City - | C1-2 | 8 AVALON PARK | Unverified | |
| 20-36-420-004-0000 | 8513 S CRANDON AVE | Owned by City - | RS-3 | 8 SOUTH CHICAGO | Unverified | |
| 25-02-112-023-0000 | 816 E 91ST ST | Owned by City - | RT-4 | 8 CHATHAM | Unverified | - |
| 25-11-117-023-0000 | 9821 S COTTAGE GROVE AVE | Owned by City - | B3-1 | 8 PULLMAN | Unverified | |
| 25-02-318-007-0000 | 9457 S COTTAGE GROVE AVE | Owned by City - | C1-2 | 8 BURNSIDE | Unverified | |
| 25-02-400-004-0000 | 9111 S WOODLAWN AVE | Owned by City - | RS-3 C1-2 | 8 BURNSIDE 8 GREATER GRAND CROSSING | Unverified Unverified | - |
| 20-26-302-001-0000 20-25-136-085-0000 | 901 E 75TH ST 7459 S BALDWIN AVE | Owned by City - Owned by City - | RS-3 | 8 SOUTH SHORE | Unverified | - |
| 25-02-417-010-0000 | 1537 E 93RD ST | Owned by City - | RS-3 | 8 CALUMET HEIGHTS | Verified | 3/21/2006 - |
| 20-26-418-018-0000 | 7732 S ANTHONY AVE | Owned by City - | M1-2 | 8 AVALON PARK | Unverified | |
| 20-35-219-026-0000 | 8120 S DORCHESTER AVE | Owned by City - | RS-2 | 8 AVALON PARK | Unverified | |
| 25-03-223-028-0000 | 728 E 90TH ST | Owned by City - | RS-3 | 8 CHATHAM | Unverified | - |
| 25-11-103-003-0000 | 1107 E 95TH ST | Owned by City - | C1-1 | 8 PULLMAN | Unverified | |
| 25-02-312-042-0000 | 1058 E 93RD ST | Owned by City - | B3-1 | 8 BURNSIDE | Unverified | - |
| 25-02-400-005-0000 | 9113 S WOODLAWN AVE 8801 S OGLESBY AVE | Owned by City - | RS-3 | 8 BURNSIDE 8 CALUMET HEIGHTS | Unverified | - |
| 25-01-215-023-0000 25-01-215-025-0000 | 8807 S OGLESBY AVE | Owned by City - Owned by City - | RS-2 RS-2 | 8 CALUMET HEIGHTS | Unverified Unverified | - |
| 20-25-133-013-0000 | 1744 E 75TH ST | Owned by City - | C1-2 | 8 SOUTH SHORE | Unverified | |
| 20-25-326-034-0000 | 1710 E 79TH ST | Owned by City - | B3-2 | 8 SOUTH SHORE | Unverified | _ |
| 20-25-324-016-0000 | 7841 S STONY ISLAND AVE | Owned by City - | C2-2 | 8 SOUTH SHORE | Unverified | - |
| 20-25-329-032-0000 | 1840 E 79TH ST | Owned by City - | B3-2 | 8 SOUTH SHORE | Unverified | |
| 20-35-104-008-0000 | 7931 S ELLIS AVE | Owned by City - | RS-3 | 8 CHATHAM | Unverified | |
| 20-36-329-021-0000 | 8651 S CONSTANCE AVE | Owned by City - | B3-1 | 8 AVALON PARK | Unverified | |
| 20-36-329-023-0000 | 8655 S CONSTANCE AVE | Owned by City - | B3-1 | 8 AVALON PARK | Unverified | - |
| 20-26-304-034-0000 20-26-115-001-0000 | 1026 E 76TH ST 7309 S COTTAGE GROVE AVE | Owned by City - | RS-3 C1-2 | 8 GREATER GRAND CROSSING 8 GREATER GRAND CROSSING | Unverified Unverified | - |
| 20-26-403-025-0000 | 7528 S DANTE AVE | Owned by City - Owned by City - | RS-3 | 8 SOUTH SHORE | Unverified | |
| 25-02-400-027-0000 | 9114 S AVALON AVE | Owned by City - | RS-3 | 8 BURNSIDE | Unverified | _ |
| 25-02-406-005-0000 | 9211 S WOODLAWN AVE | Owned by City - | RS-3 | 8 BURNSIDE | Unverified | _ |
| 25-02-412-045-0000 | 9249 S HARPER AVE | Owned by City - | B3-2 | 8 CALUMET HEIGHTS | Unverified | - |
| 25-02-415-038-0000 | 9352 S KENWOOD AVE | Owned by City - | RS-3 | 8 BURNSIDE | Unverified | |
| 20-23-420-020-0000 | 1317 E 71ST ST | Owned by City - | RS-3 | 8 SOUTH SHORE | Verified | 7/17/1975 - |
| 20-25-324-015-0000 | 7839 S STONY ISLAND AVE | Owned by City - | C2-2 | 8 SOUTH SHORE | Unverified | - |
| 20-26-115-008-0000 20-26-418-019-0000 | 7357 S COTTAGE GROVE AVE 7734 S ANTHONY AVE | Owned by City - | B3-2 M1-2 | 8 GREATER GRAND CROSSING 8 AVALON PARK | Unverified Unverified | - |
| 25-11-100-034-0000 | 9661 S COTTAGE GROVE AVE | Owned by City - Owned by City - | M3-3 | 8 PULLMAN | Unverified | - |
| 25-11-103-002-0000 | 1105 E 95TH ST | Owned by City - | C1-1 | 8 PULLMAN | Unverified | _ |
| 25-02-400-028-0000 | 9116 S AVALON AVE | Owned by City - | RS-3 | 8 BURNSIDE | Unverified | - |
| 25-02-417-019-0000 | 9334 S HARPER AVE | Owned by City - | RS-3 | 8 CALUMET HEIGHTS | Unverified | |
| 20-26-304-030-0000 | 7546 S DOBSON AVE | Owned by City - | RS-3 | 8 GREATER GRAND CROSSING | Partially Verified | |
| 20-35-208-026-0000 | 8028 S AVALON AVE | Owned by City - | RS-2 | 8 AVALON PARK | Unverified | |
| 20-25-402-021-0000 | 7500 S MERRILL AVE | Owned by City - | B3-2 | 8 SOUTH SHORE | Unverified | - |
| 20-26-124-033-0000 20-26-321-021-0000 | 848 E 75TH ST 7932 S DOBSON AVE | Owned by City - Owned by City - | B3-2 RS-3 | 8 GREATER GRAND CROSSING 8 CHATHAM | Partially Verified Unverified | - |
| 20-26-213-021-0000 | 1316 E 73RD ST | Owned by City - | RS-3 | 8 SOUTH SHORE | Partially Verified | _ |
| 25-02-406-025-0000 | 9224 S AVALON AVE | Owned by City - | RS-3 | 8 BURNSIDE | Unverified | _ |
| 20-35-117-026-0000 | 8156 S ELLIS AVE | Owned by City - | RT-4 | 8 CHATHAM | Unverified | |
| 20-36-103-006-0000 | 1839 E 79TH ST | Owned by City - | B3-2 | 8 SOUTH CHICAGO | Partially Verified | |
| 20-25-327-033-0000 | 1740 E 79TH ST | Owned by City - | B3-2 | 8 SOUTH SHORE | Unverified | |
| 20-35-117-025-0000 | 8154 S ELLIS AVE | Owned by City - | RT-4 | 8 CHATHAM | Unverified | |
| 25-02-417-013-0000 | 9316 S HARPER AVE | Owned by City - | RS-3 | 8 CALUMET HEIGHTS | Unverified | - |
| 20-26-309-007-0000 20-35-124-037-0000 | 7625 S MARYLAND AVE 1109 E 82ND ST | Owned by City - Owned by City - | RS-3 B3-1 | 8 GREATER GRAND CROSSING 8 AVALON PARK | Partially Verified Unverified | - |
| 25-02-400-014-0000 | 9141 S WOODLAWN AVE | Owned by City - | RS-3 | 8 BURNSIDE | Partially Verified | |
| 20-25-327-034-0000 | 1744 E 79TH ST | Owned by City - | B3-2 | 8 SOUTH SHORE | Unverified | _ |
| 20-25-327-032-0000 | 1738 E 79TH ST | Owned by City - | B3-2 | 8 SOUTH SHORE | Unverified | - |
| 25-02-417-015-0000 | 9322 S HARPER AVE | Owned by City - | RS-3 | 8 CALUMET HEIGHTS | Unverified | - |
| 20-26-221-006-0000 | 7317 S DANTE AVE | Owned by City - | RS-3 | 8 SOUTH SHORE | Unverified | - |
| 20-25-327-036-0000 | 1748 E 79TH ST | Owned by City - | B3-2 | 8 SOUTH SHORE | Unverified | |
| 25-01-205-010-0000 20-25-403-035-0000 | 8700 S CRANDON AVE 2151 E 75TH ST | Owned by City - Owned by City - | B3-2 C1-2 | 8 CALUMET HEIGHTS 8 SOUTH SHORE | Unverified Unverified | - |
| 20-26-312-009-0000 | 7725 S MARYLAND AVE | Owned by City - | RS-3 | 8 GREATER GRAND CROSSING | Partially Verified | |
| 25-02-113-002-0000 | 9003 S DAUPHIN AVE | Owned by City - | RT-4 | 8 BURNSIDE | Unverified | |
| 20-26-308-026-0000 | 7618 S MARYLAND AVE | Owned by City - | RS-3 | 8 GREATER GRAND CROSSING | Unverified | _ |
| 20-25-402-022-0000 | 7502 S MERRILL AVE | Owned by City - | B3-2 | 8 SOUTH SHORE | Unverified | |
| 25-03-227-018-0000 | 706 E 90TH PL | Owned by City - | RS-2 | 8 CHATHAM | Unverified | - |
| 20-26-425-005-0000 | 7813 S AVALON AVE | Owned by City - | RS-3 | 8 AVALON PARK | Unverified | |
| 20-26-304-004-0000 | 7515 S ELLIS AVE | Owned by City - | RS-3 | 8 GREATER GRAND CROSSING | Unverified | - |
| 20-35-109-023-0000 | 8030 S INGLESIDE AVE | Owned by City - Owned by City - | RS-3 PD 484 | 8 CHATHAM 8 SOUTH DEERING | Unverified Unverified | - |
| 25-01-324-024-0000 25-03-407-012-0000 | 1814 E 95TH ST 729 E 91ST PL | Owned by City - | RS-3 | 8 CHATHAM | Unverified | |
| 25-02-108-006-0000 | 8939 S DAUPHIN AVE | Owned by City - | RT-4 | 8 BURNSIDE | Partially Verified | |
| 20-26-417-024-0000 | 7742 S AVALON AVE | Owned by City - | RS-3 | 8 AVALON PARK | Unverified | - |
| 20-26-124-032-0000 | 844 E 75TH ST | Owned by City - | B3-2 | 8 GREATER GRAND CROSSING | Partially Verified | - |
| 25-03-219-031-0000 | 742 E 89TH PL | Owned by City - | B3-2 | 8 CHATHAM | Unverified | - |
| 20-35-118-039-0000 | 8153 S ELLIS AVE | Owned by City - | RT-4 | 8 CHATHAM | Unverified | - |
| 25-02-312-037-0000 | 1042 E 93RD ST | Owned by City - | B3-1 | 8 BURNSIDE | Unverified | - |
| 25-11-100-039-0000 25-03-227-014-0000 | 9649 S COTTAGE GROVE AVE 741 E 90TH ST | Owned by City - Owned by City - | M3-3 RS-3 | 8 PULLMAN 8 CHATHAM | Unverified Unverified | - |
| 20-26-124-031-0000 | 840 E 75TH ST | Owned by City - | B3-2 | 8 GREATER GRAND CROSSING | Partially Verified | |
| 25-02-315-012-0000 | 9339 S COTTAGE GROVE AVE | Owned by City - | C1-2 | 8 CHATHAM | Partially Verified | - |
| 20-26-308-025-0000 | 7616 S MARYLAND AVE | Owned by City - | RS-3 | 8 GREATER GRAND CROSSING | Unverified | - |
| 20-26-403-042-0000 | 7510 S DANTE AVE | Owned by City - | B3-2 | 8 SOUTH SHORE | Partially Verified | - |
| 20-35-223-038-0000 | 8150 S STONY ISLAND AVE | Owned by City - | C2-2 | 8 AVALON PARK | Unverified | - |
| 20-26-403-017-0000 | 7535 S DORCHESTER AVE | Owned by City - | RS-3 | 8 SOUTH SHORE 8 CHATHAM | Partially Verified | - |
| | | | | | | |
| 25-03-226-006-0000 | 621 E 90TH ST | Owned by City - | RS-2 | 8 CHATTIAIVI | Unverified | - |

| 20-26-220-023-0000 25-02-406-042-0000 25-11-100-027-0000 | 7306 S DANTE AVE | | | | | |
|------------------------------------------------------------------------------------------------------------------------------------------------------------------------------------------------------------------------------------------------------------------------------------------------------------------------------------------------------------------------------------------------------------------------------------------------------------------------------------------------------------------------------------------------------------------------------------------------------------------------------------------------------------------------------------------------------------------------------------------------------------------------------------------------------------------------------------------------------------------------------------------------------------------------------------------------------|--------------------------------------------------------------------------------------------------------------------------------------------------------------------------------------------------------------------------------------------------------------------------------------------------------------------------------------------------------------------------------------------------------------------------------------------------------------------------------------------------------------------------------------------------------------------------------------------------------------------------------------------------------------------------------------------------------------------------------------------------------------------------------------------------------------------------------------------------------------------------------------------------------------------------------------------------------------------------------------------------------------------------------------------------------------------------------------------------------------------------------------------------------------------------------------------------------------------------------------------------------------------------------------------------------------------------------------------------------------------------------------------------------------------------------------------------------------------------------------------------------------------------------------------------------------------------------------------------------------------------------------------------------------------------------------------------------------------------------------------------------------------------------------------------------------------------------------------------------------------------------------------------------------------------------------------------------------------------------------------------------------------------------------------------------------------------------------------------------------------------------|-------------------------------------------------------------------------------------------------------------------------------------------------------------------------------------------------------------------------------------------------------------------------------------------------------------------------------------------------------------------------------------------------------------------------------------------------------------------------------------------------------------------------------------------------------------------------------------------------------------------------------------------------------------------------------------------------------------------------------------------------------------------------------------------------------------------------------------------------------------------------------------------------------------------------------------------------------------------------------------------------------------------------------------------------|----------------------------------------------------------------------------------------------------------------------------------------------------------------------|--------------------------------------------------------------------------------------------------------------------------------------------------------------------------------------------------------------------------------------------------------------------------------------------------------------------------------------------------------------------------------------------------------------------------------------------------------------------------------------------------------------------------------------------------------------------------------------------------------------------------------------------------------------------------------------------------------------------------------------------------------------------------------------------------------------------------------------------------------------------------------------------------------------------------------------------------------------------------------------------------------------------------------------------------------------------------------------------------------------------------------------------------------------------------------------------------------------------------------------------------------------------------------------------------------------------------------------------------------------------------------------------------------------------------------------------------------------------------------------------------------------------------------------------------------------------------------------------------------------------------------------------------------------------------------------------------------------------------------------------------------------------------|-----------------------------------------------------------------------------------------------------------------------------------------------------------------------------------------------------------------------------------------------------------------------------------------------------------------------------------------------------------------------------------------------------------------------------------------------------------------------------------------------------------------------------------------------------------------------------------------------------------------------------------------------------------------------------------------------------------------------------------------------------------------------------|-------------------------------------------------------------------------|
| 25-11-100-027-0000 | | Owned by City - | RS-3 | 8 SOUTH SHORE | Partially Verified | |
| | 1220 E 93RD ST | Owned by City - | RS-3 | 8 BURNSIDE | Partially Verified | |
| | 9645 S COTTAGE GROVE AVE | Owned by City - | M3-3 | 8 PULLMAN | Unverified | - |
| 20-26-220-022-0000 | 7302 S DANTE AVE | Owned by City - | RS-3 | 8 SOUTH SHORE | Partially Verified | - |
| 20-26-305-004-0000 | 1041 E 75TH ST | Owned by City - | C1-2 | 8 GREATER GRAND CROSSING | Unverified | |
| 20-26-419-001-0000 | 1302 E 78TH ST | Owned by City - | M1-2 | 8 AVALON PARK | Partially Verified | _ |
| 20-35-118-038-0000 | 8155 S ELLIS AVE | Owned by City - | RT-4 | 8 CHATHAM | Unverified | _ |
| 25-02-309-022-0000 | 928 E 93RD ST | Owned by City - | C1-1 | 8 BURNSIDE | Unverified | |
| 20-35-117-027-0000 | | | | | | |
| | 8158 S ELLIS AVE | Owned by City - | RT-4 | 8 CHATHAM | Unverified | - |
| 25-02-310-013-0000 | 9239 S DREXEL AVE | Owned by City - | RS-3 | 8 BURNSIDE | Unverified | - |
| 20-26-316-008-0000 | 7723 S DOBSON AVE | Owned by City - | RS-3 | 8 GREATER GRAND CROSSING | Unverified | - |
| 20-26-126-032-0000 | 946 E 75TH ST | Owned by City - | B3-2 | 8 GREATER GRAND CROSSING | Unverified | - |
| 25-02-113-001-0000 | 9001 S DAUPHIN AVE | Owned by City - | RT-4 | 8 BURNSIDE | Unverified | - |
| 25-02-309-006-0000 | 917 E 92ND PL | Owned by City - | RS-3 | 8 BURNSIDE | Partially Verified | - |
| 20-26-203-014-0000 | 1526 E 71ST PL | Owned by City - | RT-4 | 8 SOUTH SHORE | Unverified | _ |
| 25-02-315-020-0000 | 9350 S DAUPHIN AVE | Owned by City - | C1-2 | 8 CHATHAM | Unverified | _ |
| 25-02-113-003-0000 | 9005 S DAUPHIN AVE | Owned by City - | RT-4 | 8 BURNSIDE | Unverified | |
| 20-34-223-024-0000 | 8116 S COTTAGE GROVE AVE | Owned by City - | B3-2 | 8 CHATHAM | Unverified | |
| | | | | | Unverified | |
| 20-26-300-037-0000 | 818 E 76TH ST | Owned by City - | RS-3 | 8 GREATER GRAND CROSSING | | - |
| 25-02-313-002-0000 | 9205 S GREENWOOD AVE | Owned by City - | RS-3 | 8 BURNSIDE | Unverified | - |
| 25-02-318-005-0000 | 9445 S COTTAGE GROVE AVE | Owned by City - | C1-2 | 8 BURNSIDE | Partially Verified | - |
| 25-02-312-039-0000 | 1050 E 93RD ST | Owned by City - | B3-1 | 8 BURNSIDE | Unverified | - |
| 25-02-309-005-0000 | 915 E 93RD ST | Owned by City - | M1-1 | 8 BURNSIDE | Partially Verified | |
| 20-35-118-040-0000 | 8151 S ELLIS AVE | Owned by City - | RT-4 | 8 CHATHAM | Unverified | - |
| 20-26-403-041-0000 | 1425 E 75TH ST | Owned by City - | B3-2 | 8 SOUTH SHORE | Partially Verified | _ |
| 20-26-225-008-0000 | 7433 S KIMBARK AVE | Owned by City - | RS-3 | 8 SOUTH SHORE | Unverified | _ |
| 25-02-315-025-0000 | 9351 S COTTAGE GROVE AVE | Owned by City - | C1-2 | 8 CHATHAM | Unverified | |
| 20-26-404-018-0000 | 7526 S BLACKSTONE AVE | Owned by City - | RS-3 | 8 SOUTH SHORE | Unverified | |
| | | | | | | |
| 25-02-108-003-0000 | 8923 S DAUPHIN AVE | Owned by City - | RS-3 | 8 BURNSIDE | Partially Verified | - |
| 20-34-223-025-0000 | 8120 S COTTAGE GROVE AVE | Owned by City - | B3-2 | 8 CHATHAM | Unverified | - |
| 20-26-229-010-0000 | 7423 S BLACKSTONE AVE | Owned by City - | RS-3 | 8 SOUTH SHORE | Unverified | - |
| 20-36-114-031-0000 | 8141 S ANTHONY AVE | Owned by City - | M1-2 | 8 AVALON PARK | Unverified | - |
| 20-26-303-016-0000 | 7537 S INGLESIDE AVE | Owned by City - | RS-3 | 8 GREATER GRAND CROSSING | Unverified | |
| 25-02-400-020-0000 | 9159 S WOODLAWN AVE | Owned by City - | RS-3 | 8 BURNSIDE | Unverified | |
| 20-35-200-043-0000 | 7954 S AVALON AVE | Owned by City - | RS-2 | 8 AVALON PARK | Unverified | _ |
| 20-26-125-027-0000 | 900 E 75TH ST | | B3-2 | 8 GREATER GRAND CROSSING | | |
| | | Owned by City - | | | Partially Verified | - |
| 20-26-319-006-0000 | 7817 S DREXEL AVE | Owned by City - | RS-3 | 8 GREATER GRAND CROSSING | Unverified | - |
| 25-22-304-036-0000 | 142 E 116TH ST | Owned by City - | RS-3 | 9 WEST PULLMAN | Unverified | - |
| 25-35-100-010-0000 | 500 E 134TH ST | Owned by City - | RS-3 | 9 RIVERDALE | Unverified | |
| 25-22-317-015-0000 | 354 E 118TH ST | Owned by City - | M1-1 | 9 WEST PULLMAN | Verified | 8/10/1983 - |
| 25-27-200-009-0000 | 12256 S COTTAGE GROVE AVE | Owned by City - | M3-3 | 9 RIVERDALE | Verified | 6/21/2007 - |
| | 9418 S BURNSIDE AVE | | RS-3 | 9 ROSELAND | Verified | 1/2/1996 - |
| 25-03-433-007-0000 | | Owned by City - | | | | |
| 25-15-303-009-0000 | 10717 S EDBROOKE AVE | Owned by City - | RS-3 | 9 ROSELAND | Verified | 9/27/1990 - |
| 25-28-415-006-0000 | 12319 S EDBROOKE AVE | Owned by City - | RS-2 | 9 WEST PULLMAN | Unverified | - |
| 25-22-301-006-0000 | 11527 S MICHIGAN AVE | Owned by City - | C1-1 | 9 WEST PULLMAN | Unverified | |
| 25-22-301-050-0000 | 11507 S MICHIGAN AVE | Owned by City - | C1-1 | 9 WEST PULLMAN | Unverified | _ |
| 25-22-301-051-0000 | 11507 S MICHIGAN AVE | Owned by City - | C1-1 | 9 WEST PULLMAN | Unverified | _ |
| 25-15-118-008-0000 | 10521 S STATE ST | Owned by City - | RS-3 | 9 ROSELAND | Unverified | |
| 25-15-119-058-0000 | 10600 S MICHIGAN AVE | | RS-3 | 9 ROSELAND | Unverified | |
| | | Owned by City - | | | | - |
| 25-15-120-001-0000 | 10501 S MICHIGAN AVE | Owned by City - | C1-1 | 9 ROSELAND | Unverified | - |
| 25-34-106-020-0000 | 13013 S EBERHART AVE | Owned by City - | C2-1 | 9 RIVERDALE | Unverified | - |
| 25-27-102-029-0000 | 11940 S MICHIGAN AVE | Owned by City - | B3-1 | 9 WEST PULLMAN | Unverified | |
| 25-22-320-024-0000 | 11840 S MICHIGAN AVE | Owned by City - | B3-2 | 9 WEST PULLMAN | Unverified | _ |
| 25-22-320-025-0000 | 11846 S MICHIGAN AVE | Owned by City - | B3-2 | 9 WEST PULLMAN | Unverified | _ |
| 25-22-321-004-0000 | 11841 S MICHIGAN AVE | | B3-2 | 9 WEST PULLMAN | Unverified | |
| | | Owned by City - | | | | - |
| 25-03-400-012-0000 | 429 E 91ST ST | Owned by City - | RS-2 | 9 CHATHAM | Unverified | - |
| 25-15-309-023-0000 | 10822 S MICHIGAN AVE | Owned by City - | B3-2 | 9 ROSELAND | Unverified | - |
| 25-15-318-019-0000 | 10947 S MICHIGAN AVE | Owned by City - | B3-2 | 9 ROSELAND | Unverified | |
| 25-09-412-008-0000 | 10023 S WENTWORTH AVE | | RS-2 | | | |
| | 10023 3 112111110111111111 | Owned by City - | 11.5-2 | 9 ROSELAND | Unverified | - |
| 25-09-422-025-0000 | 10120 S LAFAYETTE AVE | Owned by City - Owned by City - | RS-2 | 9 ROSELAND 9 ROSELAND | Unverified Unverified | |
| 25-09-422-025-0000 25-03-433-008-0000 | | Owned by City - | | | | - - |
| 25-03-433-008-0000 | 10120 S LAFAYETTE AVE 9424 S BURNSIDE AVE | Owned by City - Owned by City - | RS-2 RS-3 | 9 ROSELAND 9 ROSELAND | Unverified Unverified | |
| 25-03-433-008-0000 25-10-310-035-0000 | 10120 S LAFAYETTE AVE 9424 S BURNSIDE AVE 10059 S MICHIGAN AVE | Owned by City - Owned by City - Owned by City - | RS-2 RS-3 C1-1 | 9 ROSELAND 9 ROSELAND 9 ROSELAND | Unverified Unverified Unverified | |
| 25-03-433-008-0000 25-10-310-035-0000 25-15-322-027-0000 | 10120 S LAFAYETTE AVE 9424 S BURNSIDE AVE 10059 S MICHIGAN AVE 11038 S EDBROOKE AVE | Owned by City - Owned by City - Owned by City - Owned by City - | RS-2 RS-3 C1-1 RT-4 | 9 ROSELAND 9 ROSELAND 9 ROSELAND 9 ROSELAND | Unverified Unverified Unverified Unverified | |
| 25-03-433-008-0000 25-10-310-035-0000 25-15-322-027-0000 25-22-101-008-0000 | 10120 S LAFAYETTE AVE 9424 S BURNSIDE AVE 10059 S MICHIGAN AVE 11038 S EDBROOKE AVE 23 E 111TH PL | Owned by City - | RS-2 RS-3 C1-1 RT-4 B3-2 | 9 ROSELAND 9 ROSELAND 9 ROSELAND 9 ROSELAND 9 ROSELAND | Unverified Unverified Unverified Unverified Unverified | |
| 25-03-433-008-0000 25-10-310-035-0000 25-15-322-027-0000 25-22-101-008-0000 25-22-101-009-0000 | 10120 S LAFAYETTE AVE 9424 S BURNSIDE AVE 10059 S MICHIGAN AVE 11038 S EDBROOKE AVE 23 E 111TH PL 25 E 111TH PL | Owned by City - | RS-2 RS-3 C1-1 RT-4 B3-2 B3-2 | 9 ROSELAND 9 ROSELAND 9 ROSELAND 9 ROSELAND 9 ROSELAND 9 ROSELAND | Unverified Unverified Unverified Unverified Unverified Unverified | |
| 25-03-433-008-0000 25-10-310-035-0000 25-15-322-027-0000 25-22-101-008-0000 | 10120 S LAFAYETTE AVE 9424 \$ BURNSIDE AVE 10059 S MICHIGAN AVE 11038 S EDBROOKE AVE 23 E 111TH PL 10207 S MICHIGAN AVE | Owned by City - | RS-2 RS-3 C1-1 RT-4 B3-2 | 9 ROSELAND 9 ROSELAND 9 ROSELAND 9 ROSELAND 9 ROSELAND | Unverified Unverified Unverified Unverified Unverified Unverified Unverified | |
| 25-03-433-008-0000 25-10-310-035-0000 25-15-322-027-0000 25-22-101-008-0000 25-22-101-009-0000 | 10120 S LAFAYETTE AVE 9424 S BURNSIDE AVE 10059 S MICHIGAN AVE 11038 S EDBROOKE AVE 23 E 111TH PL 25 E 111TH PL | Owned by City - | RS-2 RS-3 C1-1 RT-4 B3-2 B3-2 | 9 ROSELAND 9 ROSELAND 9 ROSELAND 9 ROSELAND 9 ROSELAND 9 ROSELAND | Unverified Unverified Unverified Unverified Unverified Unverified | |
| 25-03-433-008-0000 25-10-310-035-0000 25-15-322-027-0000 25-22-101-008-0000 25-22-101-009-0000 25-10-324-003-0000 | 10120 S LAFAYETTE AVE 9424 \$ BURNSIDE AVE 10059 S MICHIGAN AVE 11038 S EDBROOKE AVE 23 E 111TH PL 10207 S MICHIGAN AVE | Owned by City - | RS-2 RS-3 C1-1 RT-4 B3-2 B3-2 C1-1 | 9 ROSELAND | Unverified Unverified Unverified Unverified Unverified Unverified Unverified | |
| 25-03-433-008-0000 25-10-310-035-0000 25-15-322-027-0000 25-22-101-008-0000 25-22-101-009-0000 25-10-324-003-0000 25-22-112-030-0000 25-22-307-025-0000 | 10120 S LAFAYETTE AVE 9424 S BURNSIDE AVE 10059 S MICHIGAN AVE 11038 S EDBROOKE AVE 23 E 111TH PL 12027 S MICHIGAN AVE 11310 S EDBROOKE AVE 11310 S EDBROOKE AVE 11524 S MICHIGAN AVE | Owned by City - | RS-2 RS-3 C1-1 RT-4 B3-2 B3-2 C1-1 RS-3 C1-1 | 9 ROSELAND | Unverified | |
| 25-03-433-008-0000 25-10-310-035-0000 25-15-322-027-0000 25-22-101-008-0000 25-22-101-009-0000 25-10-324-003-0000 25-22-307-025-0000 25-22-307-025-0000 25-22-309-018-0000 | 10120 S LAFAYETTE AVE 9424 S BURNSIDE AVE 10059 S MICHIGAN AVE 11038 S EDBROOKE AVE 23 E 111TH PL 10207 S MICHIGAN AVE 11310 S EDBROOKE AVE 11310 S EDBROOKE AVE 11624 S MICHIGAN AVE 11716 S MICHIGAN AVE | Owned by City - | RS-2 RS-3 C1-1 RT-4 B3-2 B3-2 C1-1 RS-3 C1-1 B3-1 | 9 ROSELAND 9 WEST PULLMAN 9 WEST PULLMAN | Unverified | |
| 25-03-433-008-0000 25-10-310-035-0000 25-15-322-027-0000 25-22-101-008-0000 25-22-101-009-0000 25-10-324-003-0000 25-22-112-030-0000 25-22-307-025-0000 25-22-307-025-0000 25-22-312-020-0000 | 10120 S LAFAYETTE AVE 9424 S BURNSIDE AVE 10059 S MICHIGAN AVE 11038 S EDBROOKE AVE 23 E 111TH PL 10207 S MICHIGAN AVE 11310 S EDBROOKE AVE 11510 S EDBROOKE AVE 11524 S MICHIGAN AVE 11716 S MICHIGAN AVE 341 E 116TH ST | Owned by City | RS-2 RS-3 C1-1 RT-4 B3-2 B3-2 C1-1 RS-3 C1-1 B3-1 RS-3 | 9 ROSELAND 9 WEST PULLMAN 9 WEST PULLMAN 9 WEST PULLMAN | Unverified | |
| 25-03-433-008-0000 25-10-310-035-0000 25-15-322-027-0000 25-22-101-008-0000 25-22-101-009-0000 25-10-324-003-0000 25-22-312-030-0000 25-22-307-025-0000 25-22-309-018-0000 25-22-318-023-0000 25-22-318-023-0000 | 10120 S LAFAYETTE AVE 9424 S BURNSIDE AVE 10059 S MICHIGAN AVE 11038 S EDBROOKE AVE 23 E 111TH PL 12027 S MICHIGAN AVE 11310 S EDBROOKE AVE 11310 S EDBROOKE AVE 11524 S MICHIGAN AVE 11716 S MICHIGAN AVE 11716 S MICHIGAN AVE 11808 S MICHIGAN AVE | Owned by City - | RS-2 RS-3 C1-1 RT-4 B3-2 B3-2 C1-1 RS-3 C1-1 B3-1 RS-3 B3-2 | 9 ROSELAND 9 WEST PULLMAN 9 WEST PULLMAN 9 WEST PULLMAN 9 WEST PULLMAN | Unverified | |
| 25-03-433-008-0000 25-10-310-035-00000 25-12-322-027-0000 25-22-101-008-0000 25-22-101-009-0000 25-22-112-030-0000 25-22-312-030-0000 25-22-312-020-0000 25-22-312-020-0000 25-22-318-023-0000 25-22-318-023-0000 25-22-318-021-00000 | 10120 S LAFAYETTE AVE 9424 S BURNSIDE AVE 10059 S MICHIGAN AVE 11038 S EDBROOKE AVE 23 E 111TH PL 10207 S MICHIGAN AVE 11310 S EDBROOKE AVE 11310 S EDBROOKE AVE 11304 S MICHIGAN AVE 11716 S MICHIGAN AVE 341 E 116TH ST 11808 S MICHIGAN AVE | Owned by City - | RS-2 RS-3 C1-1 RT-4 B3-2 B3-2 C1-1 RS-3 C1-1 B3-1 RS-3 B3-2 B3-2 | 9 ROSELAND 9 WEST PULLMAN | Unverified | |
| 25-03-433-008-0000 25-10-310-035-0000 25-12-320-27-0000 25-22-101-008-0000 25-22-101-009-0000 25-22-112-030-0000 25-22-317-025-0000 25-22-307-025-0000 25-22-318-021-0000 25-22-318-021-0000 25-22-318-021-0000 25-22-319-001-0000 25-12-112-029-0000 | 10120 S LAFAYETTE AVE 9424 S BURNSIDE AVE 10059 S MICHIGAN AVE 11038 S EDBROOKE AVE 23 E 111TH PL 10207 S MICHIGAN AVE 11310 S EDBROOKE AVE 11310 S EDBROOKE AVE 11624 S MICHIGAN AVE 11716 S MICHIGAN AVE 341 E 116TH ST 11808 S MICHIGAN AVE 11801 S MICHIGAN AVE 10500 S MICHIGAN AVE | Owned by City | RS-2 RS-3 C1-1 RT-4 B3-2 B3-2 C1-1 RS-3 C1-1 B3-1 RS-3 B3-2 B3-2 RM-5 | 9 ROSELAND 9 WEST PULLMAN | Unverified | |
| 25-03-433-008-0000 25-10-310-035-0000 25-12-2027-0000 25-22-101-008-0000 25-22-101-009-0000 25-22-112-030-0000 25-22-307-025-0000 25-22-309-018-0000 25-22-318-023-0000 25-22-318-023-0000 25-22-318-023-0000 25-22-319-01-0000 25-14-102-048-0000 | 10120 S LAFAYETTE AVE 9424 S BURNSIDE AVE 10059 S MICHIGAN AVE 11038 S EDBROOKE AVE 23 E 111TH PL 12027 S MICHIGAN AVE 11310 S EDBROOKE AVE 11310 S EDBROOKE AVE 11310 S EDBROOKE AVE 11716 S MICHIGAN AVE 11716 S MICHIGAN AVE 11808 S MICHIGAN AVE 11808 S MICHIGAN AVE 11801 S MICHIGAN AVE | Owned by City - | RS-2 RS-3 C1-1 RT-4 B3-2 B3-2 C1-1 RS-3 C1-1 B3-1 RS-3 B3-2 B3-2 RM-5 RS-3 | 9 ROSELAND 9 WEST PULLMAN 9 PULLMAN 9 PULLMAN 9 PULLMAN | Unverified | |
| 25-03-433-008-0000 25-10-310-035-0000 25-12-101-008-0000 25-22-101-008-0000 25-22-101-008-0000 25-22-112-030-0000 25-22-312-0000 25-22-312-020-0000 25-22-318-023-0000 25-22-318-023-0000 25-22-319-001-0000 25-14-102-048-0000 25-14-102-048-0000 25-15-121-032-00000 | 10120 S LAFAYETTE AVE 9424 S BURNSIDE AVE 10059 S MICHIGAN AVE 11038 S EDBROOKE AVE 23 E 111TH PL 10207 S MICHIGAN AVE 11310 S EDBROOKE AVE 11310 S EDBROOKE AVE 11304 S MICHIGAN AVE 11716 S MICHIGAN AVE 11716 S MICHIGAN AVE 11808 S MICHIGAN AVE 11801 S MICHIGAN AVE 11801 S MICHIGAN AVE 10505 S MARYLAND AVE 10546 S MARYLAND AVE 10546 S MARYLAND AVE | Owned by City - | RS-2 RS-3 C1-1 RT-4 B3-2 C1-1 RS-3 C1-1 B3-1 RS-3 B3-2 B3-2 RM-5 RS-3 | 9 ROSELAND 9 WEST PULLMAN 9 PULLMAN | Unverified | |
| 25-03-433-008-0000 25-10-310-035-0000 25-12-2027-0000 25-22-101-008-0000 25-22-101-009-0000 25-22-112-030-0000 25-22-307-025-0000 25-22-309-018-0000 25-22-318-023-0000 25-22-318-023-0000 25-22-318-023-0000 25-22-319-01-0000 25-14-102-048-0000 | 10120 S LAFAYETTE AVE 9424 S BURNSIDE AVE 10059 S MICHIGAN AVE 11038 S EDBROOKE AVE 23 E 111TH PL 12027 S MICHIGAN AVE 11310 S EDBROOKE AVE 11310 S EDBROOKE AVE 11310 S EDBROOKE AVE 11716 S MICHIGAN AVE 11716 S MICHIGAN AVE 11808 S MICHIGAN AVE 11808 S MICHIGAN AVE 11801 S MICHIGAN AVE | Owned by City - | RS-2 RS-3 C1-1 RT-4 B3-2 B3-2 C1-1 RS-3 C1-1 B3-1 RS-3 B3-2 B3-2 RM-5 RS-3 | 9 ROSELAND 9 WEST PULLMAN 9 PULLMAN 9 PULLMAN 9 PULLMAN | Unverified | |
| 25-03-433-008-0000 25-10-310-035-0000 25-12-101-008-0000 25-22-101-008-0000 25-22-101-008-0000 25-22-112-030-0000 25-22-312-0000 25-22-312-020-0000 25-22-318-023-0000 25-22-318-023-0000 25-22-319-001-0000 25-14-102-048-0000 25-14-102-048-0000 25-15-121-032-00000 | 10120 S LAFAYETTE AVE 9424 S BURNSIDE AVE 10059 S MICHIGAN AVE 11038 S EDBROOKE AVE 23 E 111TH PL 10207 S MICHIGAN AVE 11310 S EDBROOKE AVE 11310 S EDBROOKE AVE 11304 S MICHIGAN AVE 11716 S MICHIGAN AVE 11716 S MICHIGAN AVE 11808 S MICHIGAN AVE 11801 S MICHIGAN AVE 11801 S MICHIGAN AVE 10505 S MARYLAND AVE 10546 S MARYLAND AVE 10546 S MARYLAND AVE | Owned by City - | RS-2 RS-3 C1-1 RT-4 B3-2 C1-1 RS-3 C1-1 B3-1 RS-3 B3-2 B3-2 RM-5 RS-3 | 9 ROSELAND 9 WEST PULLMAN 9 PULLMAN | Unverified | |
| 25-03-433-008-0000 25-10-310-035-0000 25-12-2027-0000 25-22-101-008-0000 25-22-101-009-0000 25-22-112-030-0000 25-22-307-025-0000 25-22-307-025-0000 25-22-318-020-0000 25-22-318-020-0000 25-22-318-020-0000 25-14-102-048-0000 25-14-102-048-0000 25-15-512-1032-00000 25-15-512-2048-0000 | 10120 S LAFAYETTE AVE 9424 S BURNSIDE AVE 10059 S MICHIGAN AVE 11038 S EDBROOKE AVE 23 E 111TH PL 10207 S MICHIGAN AVE 11310 S EDBROOKE AVE 11310 S EDBROOKE AVE 11624 S MICHIGAN AVE 11716 S MICHIGAN AVE 31E 116TH ST 11808 S MICHIGAN AVE 10500 S MARYLAND AVE 10500 S MARYLAND AVE 10625 S EDBROOKE AVE 10410 S CORLISS AVE | Owned by City | RS-2 RS-3 C1-1 RT-4 B3-2 B3-2 C1-1 RS-3 C1-1 B3-1 RS-3 B3-2 RM-5 RS-3 RS-3 | 9 ROSELAND 9 WEST PULLMAN 9 PUST PULLMAN 9 PUST PULLMAN 9 PULLMAN 9 PULLMAN 9 PULLMAN 9 PULLMAN 9 PULLMAN 9 ROSELAND 9 POSELAND | Unverified | |
| 25-03-433-008-0000 25-10-310-035-00000 25-12-101-008-00000 25-22-101-008-00000 25-22-101-009-00000 25-22-112-030-00000 25-22-312-00000000000000000000000000000000 | 10120 S LAFAYETTE AVE 9424 S BURNSIDE AVE 10059 S MICHIGAN AVE 11038 S EDBROOKE AVE 23 E 111TH PL 10207 S MICHIGAN AVE 11310 S EDBROOKE AVE 11310 S EDBROOKE AVE 11310 S EDBROOKE AVE 11624 S MICHIGAN AVE 11716 S MICHIGAN AVE 11808 S MICHIGAN AVE 11808 S MICHIGAN AVE 11801 S MICHIGAN AVE 10500 S MARYLAND AVE 10540 S MARYLAND AVE 10625 S EDBROOKE AVE 10410 S CORUSS AVE 12256 S COTTAGE GROVE AVE 27 E 119TH ST | Owned by City | RS-2 RS-3 C1-1 RT-4 B3-2 C1-1 RS-3 C1-1 B3-1 RS-3 B3-2 RM-5 RS-3 RS-3 RS-3 RS-3 RS-3 | 9 ROSELAND 9 WEST PULLMAN 9 PULLMAN 9 PULLMAN 9 PULLMAN 9 PULLMAN 9 ROSELAND 9 PULLMAN 9 ROSELAND 9 PULLMAN 9 ROSELAND | Unverified | |
| 25-03-433-008-0000 25-10-310-035-0000 25-12-101-008-0000 25-22-101-008-0000 25-22-101-009-0000 25-22-101-009-0000 25-22-307-025-0000 25-22-307-025-0000 25-22-319-001-0000 25-22-319-001-0000 25-22-319-001-0000 25-14-102-029-0000 25-14-102-048-0000 25-15-212-048-0000 25-15-212-048-0000 25-27-200-0110-0000 25-27-200-0110-0000 25-27-200-0110-0000 25-27-100-012-0000 25-27-308-0000 | 10120 S LAFAYETTE AVE 9424 S BURNSIDE AVE 10039 S MICHIGAN AVE 11038 S EDBROOKE AVE 23 E 111TH PL 12027 S MICHIGAN AVE 11310 S EDBROOKE AVE 11310 S EDBROOKE AVE 11310 S EDBROOKE AVE 11716 S MICHIGAN AVE 11716 S MICHIGAN AVE 11716 S MICHIGAN AVE 11801 S MICHIGAN AVE 11801 S MICHIGAN AVE 11801 S MICHIGAN AVE 11801 S MICHIGAN AVE 10500 S MARYLAND AVE 10540 S MARYLAND AVE 10545 S EDBROOKE AVE 10410 S CORLISS AVE 12256 S COTTAGE GROVE AVE 27 E 119TH ST 124 E 116TH ST | Owned by City | RS-2 RS-3 C1-1 RT-4 B3-2 B3-2 C1-1 RS-3 C1-1 B3-1 RS-3 B3-2 B3-2 RM-5 RS-3 RS-3 RS-3 RS-3 RS-3 | 9 ROSELAND 9 WEST PULLMAN 9 PULLMAN 9 PULLMAN 9 PULLMAN 9 PULLMAN 9 ROSELAND 9 PULLMAN 9 ROSELAND 9 PULLMAN 9 ROSELAND 9 PULLMAN 9 ROSELAND 9 PULLMAN 9 RIVERDALE 9 WEST PULLMAN | Unverified | 8/30/2005 - |
| 25-03-433-008-0000 25-10-310-035-0000 25-15-32-027-0000 25-22-101-008-0000 25-22-101-009-0000 25-22-101-009-0000 25-22-307-025-0000 25-22-309-018-0000 25-22-312-020-0000 25-22-318-001-0000 25-22-318-001-0000 25-14-102-029-0000 25-14-102-048-0000 25-15-121-032-0000 25-15-121-032-0000 25-17-100-010-0000 25-27-200-010-0000 25-27-200-010-0000 25-22-318-0010-0000 25-22-318-0010-0000 25-22-318-0010-0000 25-22-318-0010-0000 25-22-318-0010-0000 25-22-318-0010-0000 | 10120 S LAFAYETTE AVE 9424 S BURNSIDE AVE 10039 S MICHIGAN AVE 11038 S EDBROOKE AVE 23 E 111TH PL 12027 S MICHIGAN AVE 11310 S EDBROOKE AVE 11310 S EDBROOKE AVE 11310 S EDBROOKE AVE 11716 S MICHIGAN AVE 11716 S MICHIGAN AVE 11808 S MICHIGAN AVE 11808 S MICHIGAN AVE 11801 S CORLISS AVE 10546 S MARYLAND AVE 10546 S CORLISS AVE 102256 S COTTAGE GROVE AVE 27 E 119TH ST 124 E 116TH ST | Owned by City - | RS-2 RS-3 C1-1 RT-4 B3-2 B3-2 C1-1 RS-3 C1-1 B3-1 RS-3 B3-2 RM-5 RS-3 RS-3 RS-3 RS-3 RS-3 RS-3 RS-3 RS-3 | 9 ROSELAND 9 WEST PULLMAN 9 ROSELAND 9 PULLMAN 9 ROSELAND | Unverified Verified Verified Verified | 8/30/2005 - 6/3/2002 - |
| 25-03-433-008-0000 25-10-310-035-00000 25-12-101-008-00000 25-22-101-008-00000 25-22-101-008-00000 25-22-112-030-00000 25-22-310-002-00000 25-22-310-002-00000 25-22-310-002-00000 25-22-318-002-00000 25-22-318-002-00000 25-12-12-008-00000 25-12-12-008-00000 25-15-121-008-000000 25-15-212-048-00000 25-15-212-048-0000000000000000000000000000000000 | 10120 S LAFAYETTE AVE 9424 S BURNSIDE AVE 10059 S MICHIGAN AVE 11038 S EDBROOKE AVE 23 E 111TH PL 10207 S MICHIGAN AVE 11310 S EDBROOKE AVE 11310 S EDBROOKE AVE 11310 S EDBROOKE AVE 11624 S MICHIGAN AVE 11716 S MICHIGAN AVE 11808 S MICHIGAN AVE 11801 S MICHIGAN AVE 11801 S MICHIGAN AVE 11801 S MICHIGAN AVE 10500 S MARYLAND AVE 10540 S MARYLAND AVE 10410 S CORUSS AVE 10256 S COTTAGE GROVE AVE 27 E 119TH ST 124 E 116TH ST 201 E 116TH ST 201 E 116TH ST 11016 S EDBROOKE AVE | Owned by City | RS-2 RS-3 C1-1 RT-4 B3-2 C1-1 RS-3 C1-1 B3-1 RS-3 B3-2 RM-5 RS-3 RS-3 RS-3 RS-3 RS-3 RS-3 RS-3 RS-3 | 9 ROSELAND 9 WEST PULLMAN 9 ROSELAND 9 PULLMAN 9 ROSELAND 9 WEST PULLMAN | Unverified Verified Verified Verified Verified | 8/30/2005 - 6/3/2002 - 2/5/2002 - |
| 25-03-433-008-0000 25-10-310-035-0000 25-12-101-008-0000 25-22-101-008-0000 25-22-101-009-0000 25-22-101-009-0000 25-22-307-025-0000 25-22-307-025-0000 25-22-310-009-0000 25-22-310-0000 25-22-310-0000 25-22-310-0000 25-14-102-048-0000 25-14-102-048-0000 25-15-121-048-0000 25-15-212-048-0000 25-27-200-010-0000 25-27-200-010-0000 25-27-200-011-00000 25-27-301-001-00000 25-22-311-001-00000 25-15-15-121-011-00000 25-15-15-121-011-00000 25-15-15-121-011-00000 25-15-15-121-011-00000 25-15-15-121-011-00000 25-15-15-121-011-00000 25-15-15-121-011-00000 25-15-15-121-011-0000000 | 10120 S LAFAYETTE AVE 9424 S BURNSIDE AVE 10059 S MICHIGAN AVE 11038 S EDBROOKE AVE 23 E 111TH PL 12027 S MICHIGAN AVE 11310 S EDBROOKE AVE 11310 S EDBROOKE AVE 11310 S EDBROOKE AVE 11310 S EDBROOKE AVE 11524 S MICHIGAN AVE 11716 S MICHIGAN AVE 11801 S MICHIGAN AVE 10500 S MARYLAND AVE 10546 S MARYLAND AVE 10546 S COTTAGE GROVE AVE 127 E 119TH ST 124 E 116TH ST 1201 E 116TH ST 1016 S EDBROOKE AVE 9309 S EVANS AVE | Owned by City | RS-2 RS-3 C1-1 RT-4 B3-2 B3-2 C1-1 RS-3 C1-1 B3-1 RS-3 RS-3 RS-3 RS-3 RS-3 RS-3 RS-3 RS-3 | 9 ROSELAND 9 WEST PULLMAN 9 PULLMAN 9 PULLMAN 9 PULLMAN 9 ROSELAND 9 PULLMAN 9 RUSERDALE 9 WEST PULLMAN 9 ROSELAND 9 WEST PULLMAN 9 ROSELAND 9 WEST PULLMAN 9 ROSELAND 9 WEST PULLMAN | Unverified Verified Verified Verified Verified Verified | 8/30/2005 - 6/3/2002 - 2/5/2002 - 1/12/1995 - |
| 25-03-433-008-0000 25-10-310-035-0000 25-12-101-008-0000 25-22-101-008-0000 25-22-101-009-0000 25-22-312-0000 25-22-312-0000 25-22-312-0000 25-22-312-0000 25-22-312-0000 25-22-312-00000 25-22-312-00000 25-12-110-0000 25-11-102-00000 25-15-121-032-0000 25-15-121-032-0000 25-15-121-032-0000 25-15-121-032-0000 25-15-322-018-0000 25-15-322-018-0000 25-22-311-001-0000 25-22-311-001-0000 25-22-311-001-0000 25-22-311-001-0000 25-22-311-001-0000 25-22-311-001-0000 25-22-311-001-0000 25-23-311-001-0000 25-23-311-001-0000 25-33-342-002-0000 25-33-342-002-0000 25-33-342-002-0000 | 10120 S LAFAYETTE AVE 9424 S BURNSIDE AVE 10059 S MICHIGAN AVE 11038 S EDBROOKE AVE 23 E 111TH PL 10207 S MICHIGAN AVE 11310 S EDBROOKE AVE 11310 S EDBROOKE AVE 11310 S EDBROOKE AVE 11716 S MICHIGAN AVE 11716 S MICHIGAN AVE 11808 S MICHIGAN AVE 11801 S MICHIGAN AVE 112054 S EDBROOKE AVE 10546 S MARYLAND AVE 10546 S CORLISS AVE 12256 S COTTAGE GROVE AVE 27 E 119TH ST 124 E 116TH ST 1016 S EDBROOKE AVE 9309 S EVANS AVE 12544 S WALLACE ST | Owned by City | RS-2 RS-3 C1-1 RT-4 B3-2 B3-2 C1-1 RS-3 C1-1 B3-1 RS-3 RS-3 RS-3 RS-3 RS-3 RS-3 RS-3 RS-3 | 9 ROSELAND 9 WEST PULLMAN 9 ROSELAND 9 PULLMAN 9 ROSELAND 9 PULLMAN 9 WEST PULLMAN 9 ROSELAND 9 CHATHAM 9 ROSELAND | Unverified Verified Verified Verified Verified Verified Verified Verified Verified | 8/30/2005 - 6/3/2002 - 2/5/2002 - |
| 25-03-433-008-0000 25-10-310-035-0000 25-12-101-008-0000 25-22-101-008-0000 25-22-101-009-0000 25-22-101-009-0000 25-22-307-025-0000 25-22-307-025-0000 25-22-310-009-0000 25-22-310-0000 25-22-310-0000 25-22-310-0000 25-14-102-048-0000 25-14-102-048-0000 25-15-121-048-0000 25-15-212-048-0000 25-27-200-010-0000 25-27-200-010-0000 25-27-200-011-00000 25-27-301-001-00000 25-22-311-001-00000 25-15-15-121-011-00000 25-15-15-121-011-00000 25-15-15-121-011-00000 25-15-15-121-011-00000 25-15-15-121-011-00000 25-15-15-121-011-00000 25-15-15-121-011-00000 25-15-15-121-011-0000000 | 10120 S LAFAYETTE AVE 9424 S BURNSIDE AVE 10059 S MICHIGAN AVE 11038 S EDBROOKE AVE 23 E 111TH PL 10207 S MICHIGAN AVE 11310 S EDBROOKE AVE 11310 S EDBROOKE AVE 11310 S EDBROOKE AVE 11624 S MICHIGAN AVE 11716 S MICHIGAN AVE 11808 S MICHIGAN AVE 11808 S MICHIGAN AVE 11801 S MICHIGAN AVE 10500 S MARYLAND AVE 10540 S MARYLAND AVE 10625 S EDBROOKE AVE 10410 S CORUSS AVE 12256 S COTTAGE GROVE AVE 27 E 119TH ST 124 E 116TH ST 11016 S EDBROOKE AVE 9309 S EVANS AVE 12544 S WALLACE ST 128 E 116TH ST | Owned by City | RS-2 RS-3 C1-1 RT-4 B3-2 B3-2 C1-1 RS-3 C1-1 B3-1 RS-3 RS-3 RS-3 RS-3 RS-3 RS-3 RS-3 RS-3 | 9 ROSELAND 9 WEST PULLMAN 9 PULLMAN 9 PULLMAN 9 PULLMAN 9 ROSELAND 9 PULLMAN 9 RUSERDALE 9 WEST PULLMAN 9 ROSELAND 9 WEST PULLMAN 9 ROSELAND 9 WEST PULLMAN 9 ROSELAND 9 WEST PULLMAN | Unverified Verified | 8/30/2005 - 6/3/2002 - 2/5/2002 - 1/12/1995 - |
| 25-03-433-008-0000 25-10-310-035-0000 25-12-101-008-0000 25-22-101-008-0000 25-22-101-009-0000 25-22-312-0000 25-22-312-0000 25-22-312-0000 25-22-312-0000 25-22-312-0000 25-22-312-00000 25-22-312-00000 25-12-110-0000 25-11-102-00000 25-15-121-032-0000 25-15-121-032-0000 25-15-121-032-0000 25-15-121-032-0000 25-15-322-018-0000 25-15-322-018-0000 25-22-311-001-0000 25-22-311-001-0000 25-22-311-001-0000 25-22-311-001-0000 25-22-311-001-0000 25-22-311-001-0000 25-22-311-001-0000 25-23-311-001-0000 25-23-311-001-0000 25-33-342-002-0000 25-33-342-002-0000 25-33-342-002-0000 | 10120 S LAFAYETTE AVE 9424 S BURNSIDE AVE 10059 S MICHIGAN AVE 11038 S EDBROOKE AVE 23 E 111TH PL 10207 S MICHIGAN AVE 11310 S EDBROOKE AVE 11310 S EDBROOKE AVE 11310 S EDBROOKE AVE 11716 S MICHIGAN AVE 11716 S MICHIGAN AVE 11808 S MICHIGAN AVE 11801 S MICHIGAN AVE 112054 S EDBROOKE AVE 10546 S MARYLAND AVE 10546 S CORLISS AVE 12256 S COTTAGE GROVE AVE 27 E 119TH ST 124 E 116TH ST 1016 S EDBROOKE AVE 9309 S EVANS AVE 12544 S WALLACE ST | Owned by City | RS-2 RS-3 C1-1 RT-4 B3-2 B3-2 C1-1 RS-3 C1-1 B3-1 RS-3 RS-3 RS-3 RS-3 RS-3 RS-3 RS-3 RS-3 | 9 ROSELAND 9 WEST PULLMAN 9 ROSELAND 9 PULLMAN 9 ROSELAND 9 PULLMAN 9 WEST PULLMAN 9 ROSELAND 9 CHATHAM 9 ROSELAND | Unverified Verified Verified Verified Verified Verified Verified Verified Verified | 8/30/2005 - 6/3/2002 - 2/5/2002 - 1/12/1995 - |
| 25-03-433-008-0000 25-10-310-035-00000 25-12-101-008-00000 25-22-101-008-00000 25-22-101-008-00000 25-22-112-030-00000 25-22-312-030-00000 25-22-312-030-00000 25-22-312-030-00000 25-22-318-023-00000 25-22-318-001-00000 25-14-102-048-00000 25-15-121-032-00000 25-15-212-048-00000 25-15-212-048-00000 25-27-100-012-00000 25-27-100-012-00000 25-27-100-012-00000 25-27-100-012-0000000000000000000000000000 | 10120 S LAFAYETTE AVE 9424 S BURNSIDE AVE 10059 S MICHIGAN AVE 11038 S EDBROOKE AVE 23 E 111TH PL 10207 S MICHIGAN AVE 11310 S EDBROOKE AVE 11310 S EDBROOKE AVE 11310 S EDBROOKE AVE 11624 S MICHIGAN AVE 11716 S MICHIGAN AVE 11808 S MICHIGAN AVE 11808 S MICHIGAN AVE 11801 S MICHIGAN AVE 10500 S MARYLAND AVE 10540 S MARYLAND AVE 10625 S EDBROOKE AVE 10410 S CORUSS AVE 12256 S COTTAGE GROVE AVE 27 E 119TH ST 124 E 116TH ST 11016 S EDBROOKE AVE 9309 S EVANS AVE 12544 S WALLACE ST 128 E 116TH ST | Owned by City | RS-2 RS-3 C1-1 RT-4 B3-2 C1-1 RS-3 C1-1 B3-1 RS-3 B3-2 RM-5 RS-3 RS-3 RS-3 RS-3 RS-3 RS-3 RS-3 RS-3 | 9 ROSELAND 9 WEST PULLMAN 9 PULLMAN 9 PULLMAN 9 PULLMAN 9 ROSELAND 9 PULLMAN 9 ROSELAND 9 WEST PULLMAN 9 ROSELAND 9 CHATHAM 9 ROSELAND 9 CHATHAM 9 ROSELAND | Unverified Verified | 8/30/2005 - - 6/3/2002 - 2/5/2002 - 1/12/1995 - 12/3/2018 - |
| 25-03-433-008-0000 25-10-310-035-0000 25-12-101-008-0000 25-22-101-008-0000 25-22-101-009-0000 25-22-312-0000 25-22-312-0000 25-22-312-0000 25-22-312-0000 25-22-312-0000 25-22-312-00000 25-12-102-0000 25-12-112-00000 25-13-112-00000 25-15-112-032-0000 25-15-112-032-0000 25-15-112-032-0000 25-15-112-032-0000 25-15-112-032-0000 25-15-112-032-0000 25-15-112-032-0000 25-22-314-001-0000 25-22-314-001-0000 25-22-314-001-0000 25-22-314-001-0000 25-22-314-001-0000 25-22-314-001-0000 25-22-314-001-0000 25-22-314-001-0000 25-22-314-001-0000 25-22-314-001-0000 25-22-314-001-0000 25-22-314-001-0000 25-22-314-001-0000 25-22-314-001-0000 25-22-314-001-0000 25-22-314-001-0000 25-22-314-001-0000 25-22-314-001-0000 25-22-314-001-0000 25-22-314-001-0000 25-22-314-001-0000 25-21-115-001-0000 | 10120 S LAFAYETTE AVE 9424 S BURNSIDE AVE 10039 S MICHIGAN AVE 11038 S EDBROOKE AVE 23 E 111TH PL 10207 S MICHIGAN AVE 11310 S EDBROOKE AVE 11310 S EDBROOKE AVE 11310 S EDBROOKE AVE 11310 S MICHIGAN AVE 11716 S MICHIGAN AVE 11808 S MICHIGAN AVE 11808 S MICHIGAN AVE 11801 S MICHIGAN AVE 11808 S MICHIGAN AVE 11801 S MICHIGAN AVE 11801 S MICHIGAN AVE 11801 S MICHIGAN AVE 110546 S MARYLAND AVE 10546 S FOBROOKE AVE 10410 S CORLISS AVE 12256 S COTTAGE GROVE AVE 27 E 119TH ST 124 E 116TH ST 1201 E 116TH ST 11016 S EDBROOKE AVE 9309 S EVANS AVE 12544 S WALLACE ST 128 E 116TH ST 12048 S EDBROOKE AVE | Owned by City | RS-2 RS-3 C1-1 RT-4 B3-2 B3-2 C1-1 RS-3 C1-1 B3-1 RS-3 RS-3 RS-3 RS-3 RS-3 RS-3 RS-3 RS-3 | 9 ROSELAND 9 WEST PULLMAN 9 ROSELAND 9 PULLMAN 9 ROSELAND 9 WEST PULLMAN | Unverified Verified Verified Verified Verified Unverified Unverified Unverified Unverified Unverified Unverified Unverified Unverified Unverified | 8/30/2005 - - 6/3/2002 - 2/5/2002 - 1/12/1995 - 12/3/2018 - |
| 25-03-433-008-0000 25-10-310-035-00000 25-10-310-035-00000 25-22-101-008-00000 25-22-101-008-00000 25-22-112-030-00000 25-22-312-00000000000000000000000000000000 | 10120 S LAFAYETTE AVE 9424 S BURNSIDE AVE 10059 S MICHIGAN AVE 11038 S EDBROOKE AVE 23 E 111TH PL 10207 S MICHIGAN AVE 11310 S EDBROOKE AVE 11310 S EDBROOKE AVE 11310 S EDBROOKE AVE 11624 S MICHIGAN AVE 11624 S MICHIGAN AVE 11808 S MICHIGAN AVE 11808 S MICHIGAN AVE 11808 S MICHIGAN AVE 10500 S MARYLAND AVE 10504 S MARYLAND AVE 10625 S EDBROOKE AVE 10410 S CORLISS AVE 12256 S COTTAGE GROVE AVE 27 E 119TH ST 124 E 116TH ST 1201 E 116TH ST 11016 S EDBROOKE AVE 9309 S EVANS AVE 12544 S WALLACE ST 128 E 116TH ST 12048 S EDBROOKE AVE 10507 S STATE ST 13017 S EBERHART AVE | Owned by City | RS-2 RS-3 C1-1 RT-4 B3-2 C1-1 RS-3 C1-1 B3-1 RS-3 B3-2 RM-5 RS-3 RS-3 RS-3 RS-3 RS-3 RS-3 RS-3 RS-3 | 9 ROSELAND 9 WEST PULLMAN 9 PULLMAN 9 PULLMAN 9 PULLMAN 9 PULLMAN 9 ROSELAND 9 PULLMAN 9 ROSELAND 9 CHATHAN 9 WEST PULLMAN 9 ROSELAND 9 RIVERDALE | Unverified | 8/30/2005 - - 6/3/2002 - 2/5/2002 - 1/12/1995 - 12/3/2018 - |
| 25-03-433-008-0000 25-10-310-035-0000 25-12-101-008-0000 25-22-101-008-0000 25-22-101-009-0000 25-22-101-009-0000 25-22-307-025-0000 25-22-307-025-0000 25-22-318-021-0000 25-22-318-021-0000 25-22-318-021-0000 25-14-102-048-0000 25-14-102-048-0000 25-15-212-048-0000 25-15-212-048-0000 25-27-200-010-0000 25-27-100-010-0000 25-27-100-012-0000 25-23-310-0000 25-23-310-01-0000 25-23-310-01-0000 25-23-310-01-0000 25-23-310-01-0000 25-23-310-01-0000 25-23-310-01-0000 25-23-310-01-0000 25-23-310-01-0000 25-23-310-01-0000 25-23-310-01-0000 25-23-310-01-0000 25-23-310-01-0000 25-23-310-01-0000 25-23-310-01-0000 25-23-310-01-0000 25-23-310-01-0000 25-23-310-01-0000 25-34-300-0000 25-34-300-0000 25-34-300-0000 25-34-300-0000 | 10120 S LAFAYETTE AVE 9424 S BURNSIDE AVE 10039 S MICHIGAN AVE 11038 S EDBROOKE AVE 23 E 111TH PL 12027 S MICHIGAN AVE 11310 S EDBROOKE AVE 11310 S EDBROOKE AVE 11310 S EDBROOKE AVE 11716 S MICHIGAN AVE 11716 S MICHIGAN AVE 11716 S MICHIGAN AVE 11801 S MICHIGAN AVE 110500 S MARYLAND AVE 10504 S MARYLAND AVE 10505 S EDBROOKE AVE 102156 S COTTAGE GROVE AVE 27 E 119TH ST 201 E 116TH ST 1016 S EDBROOKE AVE 9309 S EVANS AVE 12544 S WALLACE ST 128 E 116TH ST 12048 S EDBROOKE AVE 10507 S STATE ST 13017 S EBERNART AVE 13017 S EBERNART AVE | Owned by City | RS-2 RS-3 C1-1 RT-4 B3-2 B3-2 C1-1 RS-3 C1-1 B3-1 RS-3 RS-3 RS-3 RS-3 RS-3 RS-3 RS-3 RS-3 | 9 ROSELAND 9 WEST PULLMAN 9 WEST PULLMAN 9 WEST PULLMAN 9 WEST PULLMAN 9 PULLMAN 9 PULLMAN 9 PULLMAN 9 PULLMAN 9 ROSELAND 9 PULLMAN 9 RIVERDALE 9 WEST PULLMAN | Unverified Verified Verified Verified Verified Verified Verified Unverified | 8/30/2005 - - 6/3/2002 - 2/5/2002 - 1/12/1995 - 12/3/2018 - |
| 25-03-433-008-0000 25-10-310-035-0000 25-12-101-008-0000 25-22-101-008-0000 25-22-101-009-0000 25-22-112-030-0000 25-22-312-020-0000 25-22-312-020-0000 25-22-318-023-0000 25-22-318-023-0000 25-22-318-003-0000 25-13-100000 25-15-121-032-0000 25-15-121-032-0000 25-15-121-032-0000 25-15-121-032-0000 25-15-121-032-0000 25-15-121-032-0000 25-27-200-010-0000 25-27-200-010-0000 25-27-200-010-0000 25-27-200-010-0000 25-27-200-010-0000 25-27-100-010-0000 25-27-100-010-0000 25-27-118-010-0000 25-27-118-010-0000 25-28-319-080-0000 25-28-319-080-0000 25-27-115-017-0000 25-34-310-6019-0000 25-34-3106-019-00000 25-34-309-008-00000 25-34-309-008-00000 | 10120 S LAFAYETTE AVE 9424 S BURNSIDE AVE 10039 S MICHIGAN AVE 11038 S EDBROOKE AVE 23 E 111TH PL 10207 S MICHIGAN AVE 11310 S EDBROOKE AVE 11310 S EDBROOKE AVE 11310 S EDBROOKE AVE 11310 S MICHIGAN AVE 11716 S MICHIGAN AVE 11716 S MICHIGAN AVE 11808 S MICHIGAN AVE 11801 S MICHIGAN AVE 10504 S MARYLAND AVE 10540 S CORLISS AVE 10256 S COTTAGE GROVE AVE 27 E 119TH ST 124 E 116TH ST 1201 E 116TH ST 1216 E 116TH ST 1216 S EDBROOKE AVE 12544 S WALLACE ST 128 E 116TH ST 12048 S EDBROOKE AVE 10507 S STATE ST 13017 S EBERHART AVE 13551 S FOREST AVE 3356 E 136TH ST | Owned by City | RS-2 RS-3 C1-1 RT-4 B3-2 B3-2 C1-1 RS-3 C1-1 B3-1 RS-3 RS-3 RS-3 RS-3 RS-3 RS-3 RS-3 RS-3 | 9 ROSELAND 9 WEST PULLMAN 9 ROSELAND 9 PULLMAN 9 WEST PULLMAN 9 ROSELAND 9 RIVERDALE 9 RIVERDALE | Unverified Verified Verified Verified Unverified | 8/30/2005 - - 6/3/2002 - 2/5/2002 - 1/12/1995 - 12/3/2018 - |
| 25-03-433-008-000 25-10-310-035-0000 25-10-310-035-0000 25-22-101-008-0000 25-22-101-008-0000 25-22-101-008-0000 25-22-112-030-0000 25-22-112-030-0000 25-22-312-020-0000 25-22-318-022-0000 25-22-318-021-0000 25-14-102-048-0000 25-14-102-048-0000 25-15-121-032-0000 25-15-212-048-0000 25-27-100-012-0000 25-27-100-012-0000 25-27-100-012-0000 25-27-100-012-0000 25-27-100-012-0000 25-27-100-012-0000 25-27-100-012-0000 25-27-100-012-0000 25-23-31-001-0000 25-23-31-001-0000 25-23-31-001-0000 25-23-31-001-0000 25-23-31-001-0000 25-23-31-001-0000 25-34-309-0000 25-34-309-00000 25-34-309-008-0000 25-34-309-008-0000 25-34-309-008-0000 25-34-309-008-0000 25-34-309-008-0000 25-34-309-008-0000 25-34-309-008-0000 25-34-309-008-0000 25-34-309-008-0000 25-34-309-008-0000 25-34-309-008-0000 | 10120 S LAFAYETTE AVE 9424 S BURNSIDE AVE 10059 S MICHIGAN AVE 11038 S EDBROOKE AVE 23 E 111TH PL 10207 S MICHIGAN AVE 11310 S EDBROOKE AVE 11310 S EDBROOKE AVE 11310 S EDBROOKE AVE 11624 S MICHIGAN AVE 11624 S MICHIGAN AVE 11808 S MICHIGAN AVE 11808 S MICHIGAN AVE 11808 S MICHIGAN AVE 10800 S MARYLAND AVE 10804 S EDBROOKE AVE 10410 S CORLISS AVE 12256 S COTTAGE GROVE AVE 27 E 119TH ST 124 E 116TH ST 11016 S EDBROOKE AVE 9309 S EVANS AVE 12544 S WALLACE ST 128 E 116TH ST 11016 S EDBROOKE AVE 10507 S STATE ST 12048 S EDBROOKE AVE 10507 S STATE ST 13017 S EBERHART AVE 13351 S FOREST AVE 336E 136TH ST 11917 S MICHIGAN AVE | Owned by City | RS-2 RS-3 C1-1 RT-4 B3-2 C1-1 RS-3 C1-1 B3-1 RS-3 B3-2 B3-2 RM-5 RS-3 RS-3 RS-3 RS-3 RS-3 RS-3 RS-3 RS-3 | 9 ROSELAND 9 WEST PULLMAN 9 PULLMAN 9 PULLMAN 9 PULLMAN 9 PULLMAN 9 ROSELAND 9 PULLMAN 9 ROSELAND 9 CHATHAN 9 WEST PULLMAN 9 ROSELAND 9 RIVERDALE 9 RIVERDALE 9 RIVERDALE | Unverified | 8/30/2005 - - 6/3/2002 - 2/5/2002 - 1/12/1995 - 12/3/2018 - |
| 25-03-433-008-000 25-10-310-035-0000 25-12-101-008-0000 25-22-101-008-0000 25-22-101-009-0000 25-22-101-009-0000 25-22-307-025-0000 25-22-307-025-0000 25-22-318-021-0000 25-22-318-021-0000 25-22-318-021-0000 25-14-102-048-0000 25-14-102-048-0000 25-15-121-048-0000 25-15-212-048-0000 25-23-310-0000 25-15-118-001-0000 25-23-10-0000 25-23-10-0000 25-23-10-00000 25-23-10-00000 25-23-10-00000 25-23-10-00000 25-23-10-00000 25-23-304-029-0000 25-23-304-029-0000 25-23-304-029-0000 25-23-304-030-0000 25-23-34-309-00000 25-34-309-019-0000 25-34-309-019-0000 25-34-309-019-0000 25-32-7-101-00000000000000000000000000000000 | 10120 S LAFAYETTE AVE 9424 S BURNSIDE AVE 10039 S MICHIGAN AVE 11038 S EDBROOKE AVE 23 E 111TH PL 12027 S MICHIGAN AVE 11310 S EDBROOKE AVE 11310 S EDBROOKE AVE 11310 S EDBROOKE AVE 11716 S MICHIGAN AVE 11716 S MICHIGAN AVE 11716 S MICHIGAN AVE 11801 S MICHIGAN AVE 10500 S MARYLAND AVE 10504 S MARYLAND AVE 10505 S EDBROOKE AVE 10410 S CORTUSS AVE 12256 S COTTAGE GROVE AVE 27 E 119TH ST 201 E 116TH ST 1016 S EDBROOKE AVE 9309 S EVANS AVE 12544 S WALLACE ST 128 E 116TH ST 12048 S EDBROOKE AVE 10507 S STATE ST 13017 S EBERHART AVE 13551 S FOREST AVE 1336 E 136TH ST 11917 S MICHIGAN AVE 11919 S MICHIGAN AVE | Owned by City | RS-2 RS-3 C1-1 RT-4 B3-2 B3-2 C1-1 RS-3 B3-2 B3-2 RM-5 RS-3 RS-3 RS-3 RS-3 RS-3 RS-3 RS-3 RS-3 | 9 ROSELAND 9 WEST PULLMAN 9 WEST PULLMAN 9 WEST PULLMAN 9 WEST PULLMAN 9 PULLMAN 9 PULLMAN 9 PULLMAN 9 PULLMAN 9 ROSELAND 9 PULLMAN 9 ROSELAND 9 PULLMAN 9 ROSELAND 9 WEST PULLMAN 9 ROSELAND 9 RIVERDALE 9 RIVERDALE 9 RIVERDALE | Unverified Verified Verified Verified Verified Verified Verified Unverified | 8/30/2005 - - 6/3/2002 - 2/5/2002 - 1/12/1995 - 12/3/2018 - |
| 25-03-433-008-000 25-10-310-035-0000 25-10-310-035-0000 25-22-101-008-0000 25-22-101-008-0000 25-22-101-008-0000 25-22-112-030-0000 25-22-112-030-0000 25-22-312-020-0000 25-22-318-022-0000 25-22-318-021-0000 25-14-102-048-0000 25-14-102-048-0000 25-15-121-032-0000 25-15-212-048-0000 25-27-100-012-0000 25-27-100-012-0000 25-27-100-012-0000 25-27-100-012-0000 25-27-100-012-0000 25-27-100-012-0000 25-27-100-012-0000 25-27-100-012-0000 25-23-31-001-0000 25-23-31-001-0000 25-23-31-001-0000 25-23-31-001-0000 25-23-31-001-0000 25-23-31-001-0000 25-34-309-0000 25-34-309-00000 25-34-309-008-0000 25-34-309-008-0000 25-34-309-008-0000 25-34-309-008-0000 25-34-309-008-0000 25-34-309-008-0000 25-34-309-008-0000 25-34-309-008-0000 25-34-309-008-0000 25-34-309-008-0000 25-34-309-008-0000 | 10120 S LAFAYETTE AVE 9424 S BURNSIDE AVE 10059 S MICHIGAN AVE 11038 S EDBROOKE AVE 23 E 111TH PL 10207 S MICHIGAN AVE 11310 S EDBROOKE AVE 11310 S EDBROOKE AVE 11310 S EDBROOKE AVE 11624 S MICHIGAN AVE 11624 S MICHIGAN AVE 11808 S MICHIGAN AVE 11808 S MICHIGAN AVE 11808 S MICHIGAN AVE 10800 S MARYLAND AVE 10804 S EDBROOKE AVE 10410 S CORLISS AVE 12256 S COTTAGE GROVE AVE 27 E 119TH ST 124 E 116TH ST 11016 S EDBROOKE AVE 9309 S EVANS AVE 12544 S WALLACE ST 128 E 116TH ST 11016 S EDBROOKE AVE 10507 S STATE ST 12048 S EDBROOKE AVE 10507 S STATE ST 13017 S EBERHART AVE 13351 S FOREST AVE 336E 136TH ST 11917 S MICHIGAN AVE | Owned by City | RS-2 RS-3 C1-1 RT-4 B3-2 C1-1 RS-3 C1-1 B3-1 RS-3 B3-2 B3-2 RM-5 RS-3 RS-3 RS-3 RS-3 RS-3 RS-3 RS-3 RS-3 | 9 ROSELAND 9 WEST PULLMAN 9 PULLMAN 9 PULLMAN 9 PULLMAN 9 PULLMAN 9 ROSELAND 9 PULLMAN 9 ROSELAND 9 CHATHAN 9 WEST PULLMAN 9 ROSELAND 9 RIVERDALE 9 RIVERDALE 9 RIVERDALE | Unverified | 8/30/2005 - - 6/3/2002 - 2/5/2002 - 1/12/1995 - 12/3/2018 - |
| 25-03-433-008-000 25-10-310-035-0000 25-12-101-008-0000 25-22-101-008-0000 25-22-101-009-0000 25-22-101-009-0000 25-22-307-025-0000 25-22-307-025-0000 25-22-318-021-0000 25-22-318-021-0000 25-22-318-021-0000 25-14-102-048-0000 25-14-102-048-0000 25-15-121-048-0000 25-15-212-048-0000 25-23-310-0000 25-15-118-001-0000 25-23-10-0000 25-23-10-0000 25-23-10-00000 25-23-10-00000 25-23-10-00000 25-23-10-00000 25-23-10-00000 25-23-304-029-0000 25-23-304-029-0000 25-23-304-029-0000 25-23-304-030-0000 25-23-34-309-00000 25-34-309-019-0000 25-34-309-019-0000 25-34-309-019-0000 25-32-7-101-00000000000000000000000000000000 | 10120 S LAFAYETTE AVE 9424 S BURNSIDE AVE 10039 S MICHIGAN AVE 11038 S EDBROOKE AVE 23 E 111TH PL 12027 S MICHIGAN AVE 11310 S EDBROOKE AVE 11310 S EDBROOKE AVE 11310 S EDBROOKE AVE 11716 S MICHIGAN AVE 11716 S MICHIGAN AVE 11716 S MICHIGAN AVE 11801 S MICHIGAN AVE 10500 S MARYLAND AVE 10504 S MARYLAND AVE 10505 S EDBROOKE AVE 10410 S CORTUSS AVE 12256 S COTTAGE GROVE AVE 27 E 119TH ST 201 E 116TH ST 1016 S EDBROOKE AVE 9309 S EVANS AVE 12544 S WALLACE ST 128 E 116TH ST 12048 S EDBROOKE AVE 10507 S STATE ST 13017 S EBERHART AVE 13551 S FOREST AVE 1336 E 136TH ST 11917 S MICHIGAN AVE 11919 S MICHIGAN AVE | Owned by City | RS-2 RS-3 C1-1 RT-4 B3-2 B3-2 C1-1 RS-3 B3-2 B3-2 RM-5 RS-3 RS-3 RS-3 RS-3 RS-3 RS-3 RS-3 RS-3 | 9 ROSELAND 9 WEST PULLMAN 9 WEST PULLMAN 9 WEST PULLMAN 9 WEST PULLMAN 9 PULLMAN 9 PULLMAN 9 PULLMAN 9 PULLMAN 9 ROSELAND 9 PULLMAN 9 ROSELAND 9 PULLMAN 9 ROSELAND 9 WEST PULLMAN 9 ROSELAND 9 RIVERDALE 9 RIVERDALE 9 RIVERDALE | Unverified Verified Verified Verified Verified Verified Verified Unverified | 8/30/2005 - - 6/3/2002 - 2/5/2002 - 1/12/1995 - 12/3/2018 - |
| 25-03-433-008-0000 25-10-310-035-0000 25-12-101-008-0000 25-22-101-008-0000 25-22-101-009-0000 25-22-112-030-0000 25-22-312-020-0000 25-22-312-020-0000 25-22-318-023-0000 25-22-318-023-0000 25-22-318-003-0000 25-13-100000 25-13-112-029-0000 25-15-121-032-0000 25-15-121-032-0000 25-15-121-032-0000 25-15-121-032-0000 25-15-121-032-0000 25-15-121-032-0000 25-27-200-010-0000 25-27-200-010-0000 25-27-310-010-0000 25-23-319-080-0000 25-23-319-080-0000 25-23-319-080-0000 25-23-319-080-0000 25-27-115-017-0000 25-34-309-008-0000 25-34-309-008-0000 25-34-309-008-0000 25-34-309-008-0000 25-34-309-008-0000 25-34-309-010-0000 25-34-309-010-0000 25-34-309-010-0000 25-27-101-009-0000 25-27-101-009-0000 25-27-101-009-0000 25-27-101-009-0000 25-27-101-009-0000 25-27-101-0000000 25-27-101-0000000 | 10120 S LAFAYETTE AVE 9424 S BURNSIDE AVE 10039 S MICHIGAN AVE 11038 S EDBROOKE AVE 23 E 111TH PL 10207 S MICHIGAN AVE 11310 S EDBROOKE AVE 11310 S EDBROOKE AVE 11310 S EDBROOKE AVE 11310 S EDBROOKE AVE 11716 S MICHIGAN AVE 11716 S MICHIGAN AVE 11808 S MICHIGAN AVE 11801 S MICHIGAN AVE 11801 S MICHIGAN AVE 11801 S MICHIGAN AVE 11801 S MICHIGAN AVE 10504 S MARYLAND AVE 10540 S CORTINES AVE 10540 S CORTINES AVE 10215 S EDBROOKE AVE 10410 S CORLISS AVE 12256 S COTTAGE GROVE AVE 27 E 119TH ST 124 E 116TH ST 1201 E 116TH ST 1 | Owned by City | RS-2 RS-3 C1-1 RT-4 B3-2 B3-2 C1-1 RS-3 C1-1 B3-1 RS-3 RS-3 RS-3 RS-3 RS-3 RS-3 RS-3 RS-3 | 9 ROSELAND 9 WEST PULLMAN 9 ROSELAND 9 PULLMAN 9 ROSELAND 9 ROSELAND 9 WEST PULLMAN 9 ROSELAND 9 RIVERDALE 9 RIVERDALE 9 RIVERDALE 9 RIVERDALE 9 RIVERDALE | Unverified Verified Verified Verified Unverified | 8/30/2005 - - 6/3/2002 - 2/5/2002 - 1/12/1995 - 12/3/2018 - |
| 25-03-433-008-0000 25-10-310-035-0000 25-12-101-008-0000 25-22-101-009-0000 25-22-101-009-0000 25-22-112-030-0000 25-22-112-030-0000 25-22-312-0010000 25-22-312-020-0000 25-22-312-020-0000 25-22-312-020-0000 25-12-312-020-0000 25-13-102-03000 25-13-102-03000 25-13-1001-0000 25-13-121-032-0000 25-13-121-032-0000 25-13-121-032-0000 25-13-121-032-0000 25-13-130-0000 25-13-130-0000 25-13-130-0000 25-13-130-0000 25-13-130-0000 25-13-130-0000 25-13-130-0000 25-13-130-0000 25-13-130-0000 25-13-130-0000 25-13-130-0000 25-13-130-0000 25-13-130-0000 25-13-130-0000 25-13-130-00000 25-13-130-00000 25-13-130-00000 25-13-130-00000 25-13-130-00000 25-13-130-000000 25-13-130-00000000 25-13-130-0000000000000000000000000000000 | 10120 S LAFAYETTE AVE 9424 S BURNSIDE AVE 10039 S MICHIGAN AVE 11038 S EDBROOKE AVE 23 E 111TH PL 12027 S MICHIGAN AVE 11310 S EDBROOKE AVE 11310 S EDBROOKE AVE 11310 S EDBROOKE AVE 11716 S MICHIGAN AVE 11716 S MICHIGAN AVE 11716 S MICHIGAN AVE 11808 S MICHIGAN AVE 11801 S MICHIGAN AVE 11801 S MICHIGAN AVE 11801 S MICHIGAN AVE 11801 S MICHIGAN AVE 10540 S MARYLAND AVE 10540 S MARYLAND AVE 10540 S EDBROOKE AVE 10410 S CORTUSS AVE 12256 S COTTAGE GROVE AVE 27 E 119TH ST 1016 S EDBROOKE AVE 10309 S EVANS AVE 12544 S WALLACE ST 128 E 116TH ST 12048 S EDBROOKE AVE 10507 S STATE ST 13017 S EBERHART AVE 13551 S FOREST AVE 13561 S FOREST AVE 13561 S MICHIGAN AVE 11835 S MICHIGAN AVE 11835 S MICHIGAN AVE 11835 S MICHIGAN AVE 11835 S MICHIGAN AVE | Owned by City | RS-2 RS-3 C1-1 RT-4 B3-2 B3-2 C1-1 RS-3 C1-1 B3-1 RS-3 RS-3 RS-3 RS-3 RS-3 RS-3 RS-3 RS-3 | 9 ROSELAND 9 WEST PULLMAN 9 WEST PULLMAN 9 WEST PULLMAN 9 WEST PULLMAN 9 PULLMAN 9 PULLMAN 9 PULLMAN 9 PULLMAN 9 ROSELAND 9 PULLMAN 9 ROSELAND 9 PULLMAN 9 WEST PULLMAN | Unverified Verified Verified Verified Verified Verified Unverified | 8/30/2005 - - 6/3/2002 - 2/5/2002 - 1/12/1995 - 12/3/2018 - |
| 25-03-433-008-0000 25-10-310-035-00000 25-10-310-035-00000 25-22-101-008-00000 25-22-101-009-00000 25-22-112-030-00000 25-22-312-020-00000 25-22-312-020-00000 25-22-318-023-00000 25-22-318-023-00000 25-13-102-00000000000000000000000000000000 | 10120 S LAFAYETTE AVE 9424 S BURNSIDE AVE 10039 S MICHIGAN AVE 11038 S EDBROOKE AVE 23 E 111TH PL 10207 S MICHIGAN AVE 11310 S EDBROOKE AVE 11310 S EDBROOKE AVE 11310 S EDBROOKE AVE 11310 S EDBROOKE AVE 11310 S MICHIGAN AVE 11716 S MICHIGAN AVE 11801 S MICHIGAN AVE 10500 S MARYLAND AVE 10504 S MARYLAND AVE 10540 S EDBROOKE AVE 10410 S CORLISS AVE 12256 S COTTAGE GROVE AVE 27 E 119TH ST 124 E 116TH ST 1201 E 116TH ST 12048 S EDBROOKE AVE 12544 S WALLACE ST 128 E 116TH ST 12048 S EDBROOKE AVE 13551 S FOREST AVE 13551 S FOREST AVE 13551 S FOREST AVE 13551 S FOREST AVE 13355 S MICHIGAN AVE 11835 S MICHIGAN AVE 11835 S MICHIGAN AVE 11835 S MICHIGAN AVE 11835 S MICHIGAN AVE | Owned by City | RS-2 RS-3 C1-1 RT-4 B3-2 B3-2 C1-1 RS-3 C1-1 B3-1 RS-3 RS-3 RS-3 RS-3 RS-3 RS-3 RS-3 RS-3 | 9 ROSELAND 9 WEST PULLMAN 9 ROSELAND 9 PULLMAN 9 ROSELAND 9 ROSELAND 9 WEST PULLMAN | Unverified Verified Verified Verified Unverified | 8/30/2005 - - 6/3/2002 - 2/5/2002 - 1/12/1995 - 12/3/2018 - |
| 25-03-433-008-000 25-10-310-035-0000 25-12-101-008-0000 25-22-101-008-0000 25-22-101-008-0000 25-22-101-008-0000 25-22-112-030-0000 25-22-312-0000 25-22-312-0000 25-22-318-002-0000 25-22-318-002-0000 25-12-319-001-0000 25-14-102-048-0000 25-15-212-048-0000 25-15-212-048-0000 25-27-100-012-0000 25-27-100-012-0000 25-22-314-002-0000 25-27-100-012-0000 25-27-100-012-0000 25-27-100-012-0000 25-27-101-012-0000 25-28-319-008-0000 25-28-319-008-0000 25-28-319-008-0000 25-27-115-017-0000 25-34-310-0000 25-34-310-010-0000 25-34-310-010-0000 25-34-310-010-0000 25-34-310-010-0000 25-34-310-010-0000 25-34-310-010-0000 25-34-310-010-0000 25-32-310-010-0000 25-33-310-010-0000 25-33-310-010-0000 25-33-310-010-0000 25-33-310-010-0000 25-33-310-010-0000 25-33-310-010-0000 25-31-310-010-0000 25-31-310-010-0000 25-31-310-010-0000 25-31-310-010-0000 25-31-310-100-0000 25-31-310-100-0000 25-31-310-100000 25-31-310-100000 | 10120 S LAFAYETTE AVE 9424 S BURNSIDE AVE 10039 S MICHIGAN AVE 11038 S EDBROOKE AVE 23 E 111TH PL 12027 S MICHIGAN AVE 11310 S EDBROOKE AVE 11310 S MICHIGAN AVE 11310 S MICHIGAN AVE 11310 S MICHIGAN AVE 11301 S MICHIGAN AVE 11801 S MICHIGAN AVE 10800 S MARYLAND AVE 10801 S EDBROOKE AVE 10410 S CORLISS AVE 12256 S COTTAGE GROVE AVE 1256 S COTTAGE GROVE AVE 127 E 119TH ST 120 E 116TH ST 120 E 116TH ST 120 E 116TH ST 120 E 136TH ST 12048 S EDBROOKE AVE 10507 S STATE ST 12048 S EDBROOKE AVE 13017 S EBERNART AVE 13551 S FOREST AVE 336 E 136TH ST 11917 S MICHIGAN AVE 11919 S MICHIGAN AVE 11919 S MICHIGAN AVE 11835 S MICHIGAN AVE 11835 S MICHIGAN AVE 11835 S LIYON AVE 10037 S EDBROOKE AVE | Owned by City | RS-2 RS-3 C1-1 RT-4 B3-2 B3-2 C1-1 RS-3 C1-1 B3-1 RS-3 B3-2 B3-2 RM-5 RS-3 RS-3 RS-3 RS-3 RS-3 RS-3 RS-3 RS-3 | 9 ROSELAND 9 WEST PULLMAN 9 WEST PULLMAN 9 WEST PULLMAN 9 WEST PULLMAN 9 PULLMAN 9 PULLMAN 9 PULLMAN 9 RUSELAND 9 PULLMAN 9 RUSELAND 9 PULLMAN 9 ROSELAND 9 WEST PULLMAN | Unverified | 8/30/2005 - - 6/3/2002 - 2/5/2002 - 1/12/1995 - 12/3/2018 - |
| 25-03-433-008-0000 25-10-310-035-0000 25-12-101-008-0000 25-22-101-009-0000 25-22-101-009-0000 25-22-312-0000 25-22-312-0000 25-22-312-0000 25-22-312-00000 25-22-312-0010000 25-22-312-0010000 25-12-313-0010000 25-13-110-0000 25-13-110-0000 25-15-121-032-0000 25-15-121-032-0000 25-15-121-032-0000 25-15-121-032-0000 25-15-121-032-0000 25-15-121-032-0000 25-15-131-001-0000 25-22-311-001-0000 25-22-311-001-0000 25-23-310-0000 25-23-310-0000 25-23-310-0000 25-23-310-00000 25-23-310-00000 25-23-310-00000 25-23-31-001-0000 25-23-31-001-0000 25-23-31-001-0000 25-23-31-001-0000 25-23-31-001-0000 25-23-31-001-0000 25-23-31-001-0000 25-23-31-001-0000 25-23-31-001-0000 25-23-31-001-0000 25-23-31-001-0000 25-23-31-001-0000 25-23-31-001-0000 25-23-31-001-0000 25-23-31-001-0000 25-23-31-001-0000 25-23-31-001-0000 25-31-31-012-0000 25-15-31-9101-0000 25-15-31-9101-0000 | 10120 S LAFAYETTE AVE 9424 S BURNSIDE AVE 10039 S MICHIGAN AVE 11038 S EDBROOKE AVE 23 E 111TH PL 12027 S MICHIGAN AVE 11310 S EDBROOKE AVE 11310 S EDBROOKE AVE 11310 S EDBROOKE AVE 11716 S MICHIGAN AVE 11716 S MICHIGAN AVE 11716 S MICHIGAN AVE 11808 S MICHIGAN AVE 11808 S MICHIGAN AVE 11801 S MICHIGAN AVE 11801 S MICHIGAN AVE 11801 S MICHIGAN AVE 10500 S MARYLAND AVE 10540 S EDBROOKE AVE 10540 S EDBROOKE AVE 10510 S CORTISS AVE 12256 S COTTAGE GROVE AVE 27 E 119TH ST 10116 S EDBROOKE AVE 10510 S EDBROOKE AVE 10507 S STATE ST 11017 S EDBERHART AVE 13551 S FOREST AVE 13611 ST 11917 S MICHIGAN AVE 11835 S MICHIGAN AVE 11837 S MICHIGAN AVE | Owned by City | RS-2 RS-3 C1-1 RT-4 B3-2 B3-2 C1-1 RS-3 C1-1 B3-1 RS-3 RS-3 RS-3 RS-3 RS-3 RS-3 RS-3 RS-3 | 9 ROSELAND 9 WEST PULLMAN 9 WEST PULLMAN 9 WEST PULLMAN 9 WEST PULLMAN 9 PULLMAN 9 PULLMAN 9 PULLMAN 9 PULLMAN 9 ROSELAND 9 PULLMAN 9 ROSELAND 9 PULLMAN 9 WEST PULLMAN 9 ROSELAND 9 ROSELAND | Unverified Verified Verified Verified Verified Unverified | 8/30/2005 - - 6/3/2002 - 2/5/2002 - 1/12/1995 - 12/3/2018 - |
| 25-03-433-008-0000 25-10-310-035-0000 25-12-101-008-0000 25-22-101-008-0000 25-22-101-009-0000 25-22-112-030-0000 25-22-312-020-0000 25-22-312-020-0000 25-22-318-023-0000 25-22-318-023-0000 25-138-023-0000 25-138-023-0000 25-138-023-0000 25-15-121-032-0000 25-15-121-032-0000 25-15-121-032-0000 25-15-212-048-0000 25-15-212-048-0000 25-15-212-048-0000 25-22-310-010-0000 25-22-310-010-0000 25-22-310-010-0000 25-22-310-010-0000 25-22-310-010-0000 25-23-34-300-0000 25-23-34-300-0000 25-23-34-300-0000 25-34-300-0000 25-34-300-0000 25-34-300-0000 25-34-3100-0000 25-34-3100-00000 25-34-3100-00000 25-34-3100-00000 25-34-3100-00000 25-34-310-00000 25-34-310-00000 25-34-310-00000 25-34-310-00000 25-34-310-00000 25-34-310-00000 25-31-310-00000 25-31-310-00000 25-31-310-00000 25-31-310-00000 25-31-310-00000 25-31-310-00000 25-31-32-011-00000 25-31-32-011-00000 25-31-32-011-00000 25-31-32-011-00000 25-31-32-011-00000 | 10120 S LAFAYETTE AVE 9424 S BURNSIDE AVE 10039 S MICHIGAN AVE 11038 S EDBROOKE AVE 23 E 111TH PL 10207 S MICHIGAN AVE 11310 S EDBROOKE AVE 11310 S EDBROOKE AVE 11310 S EDBROOKE AVE 11310 S EDBROOKE AVE 11310 S MICHIGAN AVE 11716 S MICHIGAN AVE 11801 S MICHIGAN AVE 10500 S MARYLAND AVE 10504 S MARYLAND AVE 10505 S EDBROOKE AVE 10410 S CORLISS AVE 12256 S COTTAGE GROVE AVE 27 E 119TH ST 124 E 116TH ST 1201 E 116TH ST 11016 S EDBROOKE AVE 12544 S WALLACE ST 128 E 116TH ST 12048 S EDBROOKE AVE 13551 S FOREST AVE 13551 S FOREST AVE 13551 S FOREST AVE 13551 S FOREST AVE 13355 S MICHIGAN AVE 11919 S MICHIGAN AVE 11919 S MICHIGAN AVE 11835 S MICHIGAN AVE 11835 S MICHIGAN AVE 11835 S MICHIGAN AVE 11037 S MICHIGAN AVE 11037 S MICHIGAN AVE 11037 S MICHIGAN AVE 11037 S MICHIGAN AVE | Owned by City | RS-2 RS-3 C1-1 RT-4 B3-2 B3-2 C1-1 RS-3 C1-1 B3-1 RS-3 RS-3 RS-3 RS-3 RS-3 RS-3 RS-3 RS-3 | 9 ROSELAND 9 WEST PULLMAN 9 PULLMAN 9 PULLMAN 9 PULLMAN 9 PULLMAN 9 PULLMAN 9 ROSELAND 9 PULLMAN 9 ROSELAND 9 ROSELAND 9 CHATHAM 9 WEST PULLMAN 9 ROSELAND 9 ROSELAND 9 ROSELAND | Unverified Verified Verified Unverified | 8/30/2005 - - 6/3/2002 - 2/5/2002 - 1/12/1995 - 12/3/2018 - |
| 25-03-433-008-0000 25-10-310-035-0000 25-12-101-008-0000 25-22-101-008-0000 25-22-101-008-0000 25-22-101-008-0000 25-22-112-030-0000 25-22-312-008-0000 25-22-312-008-0000 25-22-318-002-0000 25-22-318-002-0000 25-138-002-0000 25-138-002-0000 25-138-002-0000 25-138-002-0000 25-138-002-0000 25-138-002-0000 25-138-002-0000 25-15-121-032-0000 25-15-121-032-0000 25-27-100-012-0000 25-27-100-012-0000 25-22-314-002-0000 25-22-314-002-0000 25-23-31-001-0000 25-23-31-001-0000 25-23-31-001-0000 25-23-31-001-0000 25-34-310-0000 25-34-310-0000 25-34-310-0000 25-34-310-0000 25-34-310-0000 25-34-310-0000 25-34-310-0000 25-34-310-0000 25-34-310-0000 25-34-310-0000 25-34-310-0000 25-34-310-0000 25-34-310-00000 25-34-310-0000 25-34-310-0000 25-34-310-0000 25-35-32-011-00000 25-15-332-011-0000 25-15-332-011-0000 25-15-332-011-0000 25-15-332-011-0000 25-15-332-011-0000 25-15-332-011-0000 | 10120 S LAFAYETTE AVE 9424 S BURNSIDE AVE 10039 S MICHIGAN AVE 11038 S EDBROOKE AVE 23 E 111TH PL 12027 S MICHIGAN AVE 11310 S EDBROOKE AVE 11524 S MICHIGAN AVE 11716 S MICHIGAN AVE 11716 S MICHIGAN AVE 11801 S MICHIGAN AVE 11801 S MICHIGAN AVE 11801 S MICHIGAN AVE 10500 S MARYLAND AVE 10504 S MARYLAND AVE 10505 S EDBROOKE AVE 10410 S CORUSS AVE 12256 S COTTAGE GROVE AVE 27 E 119TH ST 201 E 116TH ST 201 E 116TH ST 1016 S EDBROOKE AVE 10507 S STATE ST 12048 S EDBROOKE AVE 10507 S STATE ST 12048 S EDBROOKE AVE 10507 S STATE ST 13017 S EBERNART AVE 13551 S FOREST AVE 1361 S FOREST AVE 1361 S MICHIGAN AVE 11919 S MICHIGAN AVE 11919 S MICHIGAN AVE 11937 S EDBROOKE AVE 10937 S EDBROOKE AVE 10937 S EDBROOKE AVE 10937 S EDBROOKE AVE 11037 S MICHIGAN AVE 11037 S EDBROOKE AVE 11040 S EDBROOKE AVE | Owned by City | RS-2 RS-3 C1-1 RT-4 B3-2 B3-2 C1-1 RS-3 C1-1 B3-1 RS-3 RS-3 RS-3 RS-3 RS-3 RS-3 RS-3 RS-3 | 9 ROSELAND 9 WEST PULLMAN 9 WEST PULLMAN 9 WEST PULLMAN 9 PULLMAN 9 PULLMAN 9 PULLMAN 9 PULLMAN 9 PULLMAN 9 ROSELAND 9 PULLMAN 9 ROSELAND 9 ROSELAND 9 CHATHAM 9 WEST PULLMAN | Unverified | 8/30/2005 - - 6/3/2002 - 2/5/2002 - 1/12/1995 - 12/3/2018 - |
| 25-03-433-008-0000 25-10-310-035-0000 25-12-101-008-0000 25-22-101-008-0000 25-22-101-009-0000 25-22-112-030-0000 25-22-312-020-0000 25-22-312-020-0000 25-22-318-023-0000 25-22-318-023-0000 25-138-023-0000 25-138-023-0000 25-138-023-0000 25-15-121-032-0000 25-15-121-032-0000 25-15-121-032-0000 25-15-212-048-0000 25-15-212-048-0000 25-15-212-048-0000 25-22-310-010-0000 25-22-310-010-0000 25-22-310-010-0000 25-22-310-010-0000 25-22-310-010-0000 25-23-34-300-0000 25-23-34-300-0000 25-23-34-300-0000 25-34-300-0000 25-34-300-0000 25-34-300-0000 25-34-3100-0000 25-34-3100-00000 25-34-3100-00000 25-34-3100-00000 25-34-3100-00000 25-34-310-00000 25-34-310-00000 25-34-310-00000 25-34-310-00000 25-34-310-00000 25-34-310-00000 25-31-310-00000 25-31-310-00000 25-31-310-00000 25-31-310-00000 25-31-310-00000 25-31-310-00000 25-31-32-011-00000 25-31-32-011-00000 25-31-32-011-00000 25-31-32-011-00000 25-31-32-011-00000 | 10120 S LAFAYETTE AVE 9424 S BURNSIDE AVE 10039 S MICHIGAN AVE 11038 S EDBROOKE AVE 23 E 111TH PL 10207 S MICHIGAN AVE 11310 S EDBROOKE AVE 11310 S EDBROOKE AVE 11310 S EDBROOKE AVE 11310 S EDBROOKE AVE 11310 S MICHIGAN AVE 11716 S MICHIGAN AVE 11801 S MICHIGAN AVE 10500 S MARYLAND AVE 10504 S MARYLAND AVE 10505 S EDBROOKE AVE 10410 S CORLISS AVE 12256 S COTTAGE GROVE AVE 27 E 119TH ST 124 E 116TH ST 1201 E 116TH ST 11016 S EDBROOKE AVE 12544 S WALLACE ST 128 E 116TH ST 12048 S EDBROOKE AVE 13551 S FOREST AVE 13551 S FOREST AVE 13551 S FOREST AVE 13551 S FOREST AVE 13355 S MICHIGAN AVE 11919 S MICHIGAN AVE 11919 S MICHIGAN AVE 11835 S MICHIGAN AVE 11835 S MICHIGAN AVE 11835 S MICHIGAN AVE 11037 S MICHIGAN AVE 11037 S MICHIGAN AVE 11037 S MICHIGAN AVE 11037 S MICHIGAN AVE | Owned by City | RS-2 RS-3 C1-1 RT-4 B3-2 B3-2 C1-1 RS-3 C1-1 B3-1 RS-3 RS-3 RS-3 RS-3 RS-3 RS-3 RS-3 RS-3 | 9 ROSELAND 9 WEST PULLMAN 9 PULLMAN 9 PULLMAN 9 PULLMAN 9 PULLMAN 9 PULLMAN 9 ROSELAND 9 PULLMAN 9 ROSELAND 9 ROSELAND 9 CHATHAM 9 WEST PULLMAN 9 ROSELAND 9 ROSELAND 9 ROSELAND | Unverified Verified Verified Unverified | 8/30/2005 - - 6/3/2002 - 2/5/2002 - 1/12/1995 - 12/3/2018 - |
| 25-03-433-008-0000 25-10-310-035-0000 25-12-101-008-0000 25-22-101-008-0000 25-22-101-008-0000 25-22-101-008-0000 25-22-112-030-0000 25-22-312-008-0000 25-22-312-008-0000 25-22-318-002-0000 25-22-318-002-0000 25-138-002-0000 25-138-002-0000 25-138-002-0000 25-138-002-0000 25-138-002-0000 25-138-002-0000 25-138-002-0000 25-15-121-032-0000 25-15-121-032-0000 25-27-100-012-0000 25-27-100-012-0000 25-22-314-002-0000 25-22-314-002-0000 25-23-31-001-0000 25-23-31-001-0000 25-23-31-001-0000 25-23-31-001-0000 25-34-310-0000 25-34-310-0000 25-34-310-0000 25-34-310-0000 25-34-310-0000 25-34-310-0000 25-34-310-0000 25-34-310-0000 25-34-310-0000 25-34-310-0000 25-34-310-0000 25-34-310-0000 25-34-310-00000 25-34-310-0000 25-34-310-0000 25-34-310-0000 25-35-32-011-00000 25-15-332-011-0000 25-15-332-011-0000 25-15-332-011-0000 25-15-332-011-0000 25-15-332-011-0000 25-15-332-011-0000 | 10120 S LAFAYETTE AVE 9424 S BURNSIDE AVE 10039 S MICHIGAN AVE 11038 S EDBROOKE AVE 23 E 111TH PL 12027 S MICHIGAN AVE 11310 S EDBROOKE AVE 11524 S MICHIGAN AVE 11716 S MICHIGAN AVE 11716 S MICHIGAN AVE 11801 S MICHIGAN AVE 11801 S MICHIGAN AVE 11801 S MICHIGAN AVE 10500 S MARYLAND AVE 10504 S MARYLAND AVE 10505 S EDBROOKE AVE 10410 S CORUSS AVE 12256 S COTTAGE GROVE AVE 27 E 119TH ST 201 E 116TH ST 201 E 116TH ST 1016 S EDBROOKE AVE 10507 S STATE ST 12048 S EDBROOKE AVE 10507 S STATE ST 12048 S EDBROOKE AVE 10507 S STATE ST 13017 S EBERNART AVE 13551 S FOREST AVE 1361 S FOREST AVE 1361 S MICHIGAN AVE 11919 S MICHIGAN AVE 11919 S MICHIGAN AVE 11937 S EDBROOKE AVE 10937 S EDBROOKE AVE 10937 S EDBROOKE AVE 10937 S EDBROOKE AVE 11037 S MICHIGAN AVE 11037 S EDBROOKE AVE 11040 S EDBROOKE AVE | Owned by City | RS-2 RS-3 C1-1 RT-4 B3-2 B3-2 C1-1 RS-3 C1-1 B3-1 RS-3 RS-3 RS-3 RS-3 RS-3 RS-3 RS-3 RS-3 | 9 ROSELAND 9 WEST PULLMAN 9 WEST PULLMAN 9 WEST PULLMAN 9 PULLMAN 9 PULLMAN 9 PULLMAN 9 PULLMAN 9 PULLMAN 9 ROSELAND 9 PULLMAN 9 ROSELAND 9 ROSELAND 9 CHATHAM 9 WEST PULLMAN | Unverified | 8/30/2005 - - 6/3/2002 - 2/5/2002 - 1/12/1995 - 12/3/2018 - |

| 25-10-324-007-0000 | 10217 S MICHIGAN AVE | Owned by City | - | C1-1 | 9 ROSELAND | Unverified | - |
|------------------------------------------|----------------------------------|---------------|---|--------------|----------------------|--------------------|-------------|
| 25-10-324-036-0000 | 122 E 103RD ST | Owned by City | - | B3-2 | 9 ROSELAND | Unverified | - |
| 26-06-506-013-0000 | 77 E 93RD ST | Owned by City | - | RS-2 | 9 ROSELAND | Unverified | |
| 25-22-309-020-0000 | 11722 S MICHIGAN AVE | Owned by City | - | B3-1 | 9 WEST PULLMAN | Unverified | |
| 25-22-310-003-0000 | 11709 S MICHIGAN AVE | Owned by City | _ | B3-1 | 9 WEST PULLMAN | Unverified | - |
| 25-15-121-023-0000 | 10561 S EDBROOKE AVE | Owned by City | _ | RS-3 | 9 ROSELAND | Unverified | |
| 25-22-318-024-0000 | 11810 S MICHIGAN AVE | | | B3-2 | 9 WEST PULLMAN | Unverified | |
| | | Owned by City | - | | | | - |
| 25-14-101-043-0000 | 10428 S MARYLAND AVE | Owned by City | - | RS-3 | 9 PULLMAN | Unverified | - |
| 25-14-102-047-0000 | 10544 S MARYLAND AVE | Owned by City | - | RS-3 | 9 PULLMAN | Unverified | - |
| 25-15-212-006-0000 | 10415 S COTTAGE GROVE AVE | Owned by City | - | RS-2 | 9 PULLMAN | Unverified | - |
| 25-35-100-016-0000 | 1108 E 133RD ST | Owned by City | - | RS-3 | 9 RIVERDALE | Unverified | - |
| 25-34-115-031-0000 | 13338 S RIVERDALE AVE | Owned by City | - | RS-3 | 9 RIVERDALE | Unverified | - |
| 25-22-319-007-0000 | 11819 S MICHIGAN AVE | Owned by City | - | B3-2 | 9 WEST PULLMAN | Partially Verified | 3/26/1991 - |
| 25-15-309-024-0000 | 10828 S MICHIGAN AVE | Owned by City | - | B3-2 | 9 ROSELAND | Verified | 4/19/2005 - |
| 25-27-200-012-0000 | 12534 S COTTAGE GROVE AVE | Owned by City | _ | M3-3 | 9 RIVERDALE | Verified | 4/20/2007 - |
| 25-22-304-027-0000 | 120 E 116TH ST | Owned by City | _ | C1-1 | 9 WEST PULLMAN | Unverified | ,, |
| 25-34-101-004-0000 | 13319 S INDIANA AVE | Owned by City | | RS-2 | 9 RIVERDALE | Verified | 4/7/2010 - |
| | | | - | | | | |
| 25-22-314-043-0000 | 130 E 118TH ST | Owned by City | - | RS-3 | 9 WEST PULLMAN | Verified | 8/22/1995 - |
| 25-22-217-022-0000 | 11320 S FRONT AVE | Owned by City | - | C1-1 | 9 ROSELAND | Verified | 3/10/1997 - |
| 25-34-101-013-0000 | 13300 S PRAIRIE AVE | Owned by City | - | B3-2 | 9 RIVERDALE | Unverified | - |
| 25-22-304-028-0000 | 122 E 116TH ST | Owned by City | - | C1-1 | 9 WEST PULLMAN | Unverified | - |
| 25-27-115-014-0000 | 12042 S EDBROOKE AVE | Owned by City | - | RS-3 | 9 WEST PULLMAN | Unverified | - |
| 25-28-414-022-0000 | 12342 S EDBROOKE AVE | Owned by City | - | RS-2 | 9 WEST PULLMAN | Unverified | |
| 25-22-303-062-0000 | 374 E KENSINGTON AVE | Owned by City | - | B3-1 | 9 WEST PULLMAN | Unverified | - |
| 25-15-118-002-0000 | 10503 S STATE ST | Owned by City | _ | RS-3 | 9 ROSELAND | Unverified | _ |
| 25-15-118-018-0000 | 10551 S STATE ST | Owned by City | _ | RS-3 | 9 ROSELAND | Unverified | |
| 25-15-119-033-0000 | 34 E 107TH ST | Owned by City | | RS-3 | 9 ROSELAND | Unverified | |
| | 234 E 134TH ST | | - | RS-2 | 9 RIVERDALE | Unverified | |
| 25-34-101-024-0000 | | Owned by City | - | | | | - |
| 25-28-207-056-0000 | 11908 S STATE ST | Owned by City | - | B1-1 | 9 WEST PULLMAN | Unverified | - |
| 25-22-217-023-0000 | 11326 S FRONT AVE | Owned by City | - | M1-2 | 9 ROSELAND | Verified | 3/10/1997 - |
| 25-09-427-020-0000 | 10210 S LA SALLE ST | Owned by City | - | RS-2 | 9 ROSELAND | Unverified | - |
| 25-03-404-021-0000 | 454 E 92ND ST | Owned by City | - | RS-2 | 9 CHATHAM | Unverified | - |
| 25-15-310-025-0000 | 10818 S EDBROOKE AVE | Owned by City | - | RS-3 | 9 ROSELAND | Unverified | |
| 25-15-318-039-0000 | 10944 S EDBROOKE AVE | Owned by City | - | RT-4 | 9 ROSELAND | Unverified | - |
| 25-09-416-018-0000 | 348 W 101ST PL | Owned by City | _ | RS-2 | 9 ROSELAND | Unverified | |
| 25-09-423-015-0000 | 10157 S LAFAYETTE AVE | Owned by City | | RS-2 | 9 ROSELAND | Unverified | |
| 25-03-422-023-0000 | 725 E 93RD ST | Owned by City | _ | RS-3 | 9 CHATHAM | Unverified | |
| | | | - | | | | - |
| 25-22-102-035-0000 | 11152 S EDBROOKE AVE | Owned by City | - | B1-3 | 9 ROSELAND | Unverified | - |
| 25-22-107-011-0000 | 11235 S MICHIGAN AVE | Owned by City | - | B3-3 | 9 ROSELAND | Unverified | - |
| 25-22-112-007-0000 | 11327 S MICHIGAN AVE | Owned by City | - | RS-3 | 9 ROSELAND | Unverified | - |
| 25-22-113-020-0000 | 11353 S EDBROOKE AVE | Owned by City | - | RS-3 | 9 ROSELAND | Unverified | - |
| 25-22-113-062-0000 | 11321 S EDBROOKE AVE | Owned by City | - | RS-3 | 9 ROSELAND | Unverified | - |
| 25-22-307-022-0000 | 11614 S MICHIGAN AVE | Owned by City | - | C1-1 | 9 WEST PULLMAN | Unverified | - |
| 25-15-120-029-0000 | 10609 S MICHIGAN AVE | Owned by City | - | RT-4 | 9 ROSELAND | Unverified | - |
| 25-22-313-024-0000 | 11734 S MICHIGAN AVE | Owned by City | - | B3-1 | 9 WEST PULLMAN | Unverified | _ |
| 25-22-314-016-0000 | 135 E 117TH PL | Owned by City | _ | RS-3 | 9 WEST PULLMAN | Unverified | |
| 25-22-318-028-0000 | | | | B3-2 | 9 WEST PULLMAN | Unverified | |
| | 11822 S MICHIGAN AVE | Owned by City | - | | | | - |
| 25-14-101-041-0000 | 10422 S MARYLAND AVE | Owned by City | - | RS-3 | 9 PULLMAN | Unverified | - |
| 25-15-303-019-0000 | 10753 S EDBROOKE AVE | Owned by City | - | RS-3 | 9 ROSELAND | Unverified | - |
| 25-22-304-035-0000 | 140 E 116TH ST | Owned by City | - | RS-3 | 9 WEST PULLMAN | Unverified | - |
| 25-09-329-025-0000 | 500 W 103RD ST | Owned by City | - | C2-1 | 9 WASHINGTON HEIGHTS | Verified | 5/5/2005 - |
| 25-22-304-032-0000 | 132 E 116TH ST | Owned by City | - | RS-3 | 9 WEST PULLMAN | Unverified | - |
| 25-22-304-033-0000 | 134 E 116TH ST | Owned by City | - | RS-3 | 9 WEST PULLMAN | Unverified | - |
| 25-22-304-031-0000 | 130 E 116TH ST | Owned by City | - | RS-3 | 9 WEST PULLMAN | Unverified | |
| 25-27-114-021-0000 | 12040 S MICHIGAN AVE | Owned by City | - | RS-3 | 9 WEST PULLMAN | Unverified | _ |
| 25-27-128-005-0000 | 12201 S INDIANA AVE | Owned by City | _ | RT-4 | 9 WEST PULLMAN | Unverified | _ |
| 25-15-108-010-0000 | 57 E 103RD PL | Owned by City | _ | RS-3 | 9 ROSELAND | Unverified | |
| | | | | | | | |
| 25-15-118-009-0000 25-22-320-026-0000 | 10523 S STATE ST | Owned by City | - | RS-3 | 9 ROSELAND | Unverified | - |
| | 11850 S MICHIGAN AVE | Owned by City | - | B3-2 | 9 WEST PULLMAN | Unverified | - |
| 25-03-422-001-0000 | 9301 S LYON AVE | Owned by City | - | RS-3 | 9 CHATHAM | Unverified | - |
| 25-15-310-036-0000 | 10852 S EDBROOKE AVE | Owned by City | - | RS-3 | 9 ROSELAND | Unverified | - |
| 25-15-317-040-0000 | 10925 S WABASH AVE | Owned by City | - | RS-3 | 9 ROSELAND | Unverified | - |
| 25-09-415-004-0000 | 10010 S STATE ST | Owned by City | - | RS-3 | 9 ROSELAND | Unverified | - |
| 25-10-309-022-0000 | 53 E 100TH PL | Owned by City | - | RS-3 | 9 ROSELAND | Unverified | - |
| 25-22-106-022-0000 | 26 E 113TH ST | Owned by City | - | B3-2 | 9 ROSELAND | Unverified | = = |
| 25-10-324-017-0000 | 10247 S MICHIGAN AVE | Owned by City | - | B3-1 | 9 ROSELAND | Unverified | - |
| 25-10-324-039-0000 | 132 E 103RD ST | Owned by City | _ | B3-2 | 9 ROSELAND | Unverified | _ |
| 25-22-306-022-0000 | 357 E KENSINGTON AVE | Owned by City | _ | B3-1 | 9 WEST PULLMAN | Unverified | |
| 25-22-307-024-0000 | | | | | 9 WEST PULLMAN | | |
| | 11620 S MICHIGAN AVE | Owned by City | - | C1-1 | | Unverified | - |
| 25-22-309-019-0000 | 11718 S MICHIGAN AVE | Owned by City | - | B3-1 | 9 WEST PULLMAN | Unverified | - |
| 25-22-318-025-0000 | 11812 S MICHIGAN AVE | Owned by City | - | B3-2 | 9 WEST PULLMAN | Unverified | - |
| 25-22-319-009-0000 | 11825 S MICHIGAN AVE | Owned by City | - | B3-2 | 9 WEST PULLMAN | Unverified | - |
| 25-03-108-036-0000 | 8846 S INDIANA AVE | Owned by City | - | RS-2 | 9 CHATHAM | Unverified | |
| 25-27-100-011-0000 | 25 E 119TH ST | Owned by City | - | B3-1 | 9 WEST PULLMAN | Verified | 8/30/2005 - |
| 25-15-310-047-0000 | 10831 S MICHIGAN AVE | Owned by City | - | B3-2 | 9 ROSELAND | Verified | 4/1/2002 - |
| 25-27-128-003-0000 | 12201 S INDIANA AVE | Owned by City | - | RT-4 | 9 WEST PULLMAN | Unverified | |
| 25-27-128-008-0000 | 12215 S INDIANA AVE | Owned by City | - | M3-3 | 9 WEST PULLMAN | Unverified | |
| 25-28-414-021-0000 | 12340 S EDBROOKE AVE | Owned by City | - | RS-2 | 9 WEST PULLMAN | Unverified | - |
| 25-03-209-021-0000 | 553 E 88TH ST | Owned by City | _ | RS-2 | 9 CHATHAM | Verified | 4/25/1996 - |
| 25-15-107-011-0000 | 10353 S STATE ST | Owned by City | _ | RS-3 | 9 ROSELAND | Unverified | - 1/23/1230 |
| 25-15-109-019-0000 | | | _ | | | Unverified | _ |
| | 118 E 104TH ST 114 E 104TH PL | Owned by City | - | RS-3 | 9 ROSELAND | | - |
| 25-15-112-018-0000 | | Owned by City | - | RS-3 | 9 ROSELAND | Unverified | - |
| 25-34-106-022-0000 | 13001 S EBERHART AVE | Owned by City | - | C2-1 | 9 RIVERDALE | Unverified | - |
| 25-28-207-024-0000 | 11902 S STATE ST | Owned by City | - | B1-1 | 9 WEST PULLMAN | Unverified | - |
| 25-22-320-017-0000 | 22 E 119TH ST | Owned by City | - | RS-3 | 9 WEST PULLMAN | Unverified | - |
| 25-22-320-023-0000 | 11834 S MICHIGAN AVE | Owned by City | - | B3-2 | 9 WEST PULLMAN | Unverified | |
| 25-03-415-010-0000 | 625 E 92ND PL | Owned by City | - | RS-3 | 9 CHATHAM | Unverified | - |
| 25-10-308-012-0000 | 17 E 100TH ST | Owned by City | - | RS-3 | 9 ROSELAND | Unverified | - |
| 25-15-322-016-0000 | 127 E 110TH ST | Owned by City | - | RT-4 | 9 ROSELAND | Unverified | _ |
| 25-15-322-026-0000 | 11036 S EDBROOKE AVE | Owned by City | _ | RT-4 | 9 ROSELAND | Unverified | |
| | | | - | RI-4 RS-3 | 9 PULLMAN | Unverified | - |
| 25-15-404-052-0000 | 10760 S CHAMPLAIN AVE | Owned by City | | | | | - |
| 25-22-101-010-0000 | 27 E 111TH PL | Owned by City | - | B3-2 | 9 ROSELAND | Unverified | - |
| 25-22-101-025-0000 | 30 E 112TH ST | Owned by City | - | B1-2 | 9 ROSELAND | Unverified | - |
| 25-22-101-026-0000 | 32 E 112TH ST | Owned by City | - | B1-2 | 9 ROSELAND | Unverified | - |
| 25-22-112-025-0000 | 11417 S MICHIGAN AVE | Owned by City | - | C1-3 | 9 ROSELAND | Unverified | - |
| 25-22-306-078-0000 | 383 E KENSINGTON AVE | Owned by City | - | B3-1 | 9 WEST PULLMAN | Unverified | - |
| 25-22-310-005-0000 | 11717 S MICHIGAN AVE | Owned by City | - | B3-1 | 9 WEST PULLMAN | Unverified | - |
| 25-22-312-021-0000 | 345 E 116TH ST | Owned by City | - | RS-3 | 9 WEST PULLMAN | Unverified | - |
| 25-22-318-027-0000 | 11820 S MICHIGAN AVE | Owned by City | - | B3-2 | 9 WEST PULLMAN | Unverified | _ |
| 25-22-318-029-0000 | 11824 S MICHIGAN AVE | Owned by City | _ | B3-2 | 9 WEST PULLMAN | Unverified | - |
| 25-03-208-037-0000 | 442 E 88TH PL | Owned by City | _ | RS-2 | 9 CHATHAM | Unverified | - |
| 2J-UJ-2U0-UJ/-UUUU | 774 L 00111 FL | Owned by City | - | NJ-Z | 2 CHATHAM | Onvermen | |
| | | | | | | | |

| 25-15-121-026-0000 | 10605 S EDBROOKE AVE | Owned by City | - | RS-3 | 9 ROSELAND | Unverified | - | - |
|--------------------|--------------------------------------|---------------|---|---------|----------------------|--------------------|---|-------------|
| 25-15-212-054-0000 | 10400 S CORLISS AVE | Owned by City | - | RS-3 | 9 PULLMAN | Unverified | - | - |
| 25-15-228-001-0000 | 10601 S CHAMPLAIN AVE | Owned by City | - | RS-3 | 9 PULLMAN | Unverified | - | - |
| 25-15-301-029-0000 | 10744 S MICHIGAN AVE | Owned by City | - | B3-2 | 9 ROSELAND | Unverified | - | - |
| 25-22-306-026-0000 | 371 E KENSINGTON AVE | Owned by City | - | B3-1 | 9 WEST PULLMAN | Partially Verified | | 9/7/2005 - |
| 25-22-311-013-0000 | 11631 S INDIANA AVE | Owned by City | Υ | RS-3 | 9 WEST PULLMAN | Partially Verified | - | - |
| 25-22-304-034-0000 | 136 E 116TH ST | Owned by City | - | RS-3 | 9 WEST PULLMAN | Unverified | - | - |
| 25-03-426-002-0000 | 9405 S BURNSIDE AVE | Owned by City | - | RS-3 | 9 CHATHAM | Verified | | 7/25/2002 - |
| 25-27-104-040-0000 | 11956 S PRAIRIE AVE | Owned by City | - | RS-3 | 9 WEST PULLMAN | Unverified | - | - |
| 25-28-414-018-0000 | 12330 S EDBROOKE AVE | Owned by City | - | RS-2 | 9 WEST PULLMAN | Unverified | - | - |
| 25-28-414-019-0000 | 12334 S EDBROOKE AVE | Owned by City | - | RS-2 | 9 WEST PULLMAN | Unverified | - | • |
| 25-28-415-007-0000 | 12323 S EDBROOKE AVE | Owned by City | - | RS-2 | 9 WEST PULLMAN | Unverified | - | - |
| 25-28-415-008-0000 | 12327 S EDBROOKE AVE | Owned by City | - | RS-2 | 9 WEST PULLMAN | Unverified | - | • |
| 25-28-415-011-0000 | 12337 S EDBROOKE AVE | Owned by City | - | RS-2 | 9 WEST PULLMAN | Unverified | - | - |
| 25-15-107-012-0000 | 10355 S STATE ST | Owned by City | - | RS-3 | 9 ROSELAND | Unverified | - | - |
| 25-15-111-045-0000 | 61 E 104TH ST | Owned by City | - | PD 1120 | 9 ROSELAND | Unverified | - | - |
| 25-34-404-006-0000 | 13421 S EVANS AVE | Owned by City | - | RS-2 | 9 RIVERDALE | Unverified | - | |
| 25-28-207-023-0000 | 11900 S STATE ST | Owned by City | - | B1-1 | 9 WEST PULLMAN | Unverified | - | - |
| 25-28-207-025-0000 | 11904 S STATE ST | Owned by City | - | B1-1 | 9 WEST PULLMAN | Unverified | _ | _ |
| 25-09-323-015-0000 | 442 W 102ND ST | Owned by City | _ | RS-2 | 9 WASHINGTON HEIGHTS | Unverified | _ | _ |
| 25-09-427-033-0000 | 158 W 103RD ST | Owned by City | _ | B3-1 | 9 ROSELAND | Unverified | _ | _ |
| 25-10-324-002-0000 | 10207 S MICHIGAN AVE | Owned by City | _ | C1-1 | 9 ROSELAND | Unverified | _ | _ |
| 25-15-322-015-0000 | 123 E 110TH ST | Owned by City | - | RT-4 | 9 ROSELAND | Unverified | _ | _ |
| 25-15-323-030-0000 | 156 E 111TH ST | Owned by City | - | RT-4 | 9 ROSELAND | Unverified | - | - |
| 25-15-404-056-0000 | 10770 S CHAMPLAIN AVE | Owned by City | - | RS-3 | 9 PULLMAN | Unverified | _ | _ |
| 25-22-101-024-0000 | 26 E 112TH ST | Owned by City | - | B1-2 | 9 ROSELAND | Unverified | _ | _ |
| 25-22-101-027-0000 | 34 E 112TH ST | Owned by City | _ | B1-2 | 9 ROSELAND | Unverified | _ | _ |
| 25-22-112-009-0000 | 11339 S MICHIGAN AVE | Owned by City | _ | RS-3 | 9 ROSELAND | Unverified | _ | _ |
| 25-22-113-006-0000 | 11315 S EDBROOKE AVE | Owned by City | _ | RS-3 | 9 ROSELAND | Unverified | _ | _ |
| 25-22-310-006-0000 | 11723 S MICHIGAN AVE | Owned by City | _ | B3-1 | 9 WEST PULLMAN | Unverified | _ | _ |
| 25-15-120-070-0000 | 10622 S EDBROOKE AVE | Owned by City | _ | RS-3 | 9 ROSELAND | Unverified | _ | _ |
| 25-22-319-002-0000 | 11805 S MICHIGAN AVE | Owned by City | _ | B3-2 | 9 WEST PULLMAN | Unverified | _ | _ |
| 25-14-101-032-0000 | 10404 S MARYLAND AVE | Owned by City | _ | RS-3 | 9 PULLMAN | Unverified | _ | _ |
| 25-14-101-032-0000 | 10404 S MARYLAND AVE | Owned by City | _ | RS-3 | 9 PULLMAN | Unverified | _ | - |
| 25-15-121-076-0000 | 142 E 107TH ST | Owned by City | | RS-3 | 9 ROSELAND | Unverified | | |
| 25-15-300-006-0000 | 10717 S STATE ST | Owned by City | - | RS-3 | 9 ROSELAND | Unverified | - | - |
| | 10717 S STATE ST 10721 S STATE ST | | - | RS-3 | 9 ROSELAND | Unverified | - | - |
| 25-15-300-008-0000 | 11633 S INDIANA AVE | Owned by City | Y | | | | - | - |
| 25-22-311-012-0000 | | Owned by City | Y | RS-3 | 9 WEST PULLMAN | Partially Verified | - | - |
| 25-15-406-049-0000 | 10801 S COTTAGE GROVE AVE | Owned by City | 1 | M1-1 | 9 PULLMAN | Unverified | - | - |
| 25-22-316-001-0000 | 319 E 117TH ST | Owned by City | - | M1-1 | 9 WEST PULLMAN | Unverified | - | - |
| 25-27-129-033-0000 | 12254 S MICHIGAN AVE | Owned by City | - | B3-1 | 9 WEST PULLMAN | Unverified | - | - |
| 25-28-415-010-0000 | 12333 S EDBROOKE AVE | Owned by City | - | RS-2 | 9 WEST PULLMAN | Unverified | - | - |
| 25-22-303-065-0000 | 382 E KENSINGTON AVE | Owned by City | - | B3-1 | 9 WEST PULLMAN | Unverified | - | - |
| 25-15-112-017-0000 | 10421 S MICHIGAN AVE | Owned by City | - | C1-1 | 9 ROSELAND | Unverified | - | - |
| 25-15-119-014-0000 | 10549 S WABASH AVE | Owned by City | - | RS-3 | 9 ROSELAND | Unverified | - | - |
| 25-15-119-038-0000 | 46 E 107TH ST | Owned by City | - | B1-1 | 9 ROSELAND | Unverified | - | - |
| 25-15-119-057-0000 | 10564 S MICHIGAN AVE | Owned by City | - | RS-3 | 9 ROSELAND | Unverified | - | - |
| 25-28-205-047-0000 | 109 W 119TH ST | Owned by City | - | B1-1 | 9 WEST PULLMAN | Unverified | - | - |
| 25-34-314-020-0000 | 541 E 134TH ST | Owned by City | - | M1-1 | 9 RIVERDALE | Unverified | - | - |
| 25-27-102-028-0000 | 11938 S MICHIGAN AVE | Owned by City | - | B3-1 | 9 WEST PULLMAN | Unverified | - | - |
| 25-22-321-003-0000 | 11839 S MICHIGAN AVE | Owned by City | - | B3-2 | 9 WEST PULLMAN | Unverified | - | - |
| 25-22-324-002-0000 | 332 E 119TH ST | Owned by City | - | RS-3 | 9 WEST PULLMAN | Unverified | - | - |
| 25-03-404-020-0000 | 452 E 92ND ST | Owned by City | - | RS-2 | 9 CHATHAM | Unverified | - | - |
| 25-15-318-011-0000 | 10925 S MICHIGAN AVE | Owned by City | - | B3-2 | 9 ROSELAND | Unverified | - | - |
| 25-15-318-017-0000 | 10941 S MICHIGAN AVE | Owned by City | - | B3-2 | 9 ROSELAND | Unverified | - | - |
| 25-15-318-018-0000 | 10945 S MICHIGAN AVE | Owned by City | - | B3-2 | 9 ROSELAND | Unverified | - | - |
| 25-22-101-011-0000 | 29 E 111TH PL | Owned by City | - | B3-2 | 9 ROSELAND | Unverified | - | - |
| 25-10-324-004-0000 | 10209 S MICHIGAN AVE | Owned by City | - | C1-1 | 9 ROSELAND | Unverified | - | - |
| 25-22-112-004-0000 | 11315 S MICHIGAN AVE | Owned by City | - | B3-2 | 9 ROSELAND | Unverified | - | - |
| 25-22-116-055-0000 | 11418 S CALUMET AVE | Owned by City | - | RS-3 | 9 ROSELAND | Unverified | - | - |
| 25-22-306-021-0000 | 355 E KENSINGTON AVE | Owned by City | - | B3-1 | 9 WEST PULLMAN | Unverified | - | • |
| 25-22-310-002-0000 | 11707 S MICHIGAN AVE | Owned by City | - | B3-1 | 9 WEST PULLMAN | Unverified | - | - |
| 25-15-120-002-0000 | 10503 S MICHIGAN AVE | Owned by City | - | C1-1 | 9 ROSELAND | Unverified | - | - |
| 25-15-100-012-0000 | 8 E 103RD PL | Owned by City | - | RS-3 | 9 ROSELAND | Unverified | - | - |
| 25-15-107-009-0000 | 10347 S STATE ST | Owned by City | - | RS-3 | 9 ROSELAND | Unverified | - | - |
| 25-15-218-074-0000 | 658 E 105TH PL | Owned by City | - | RS-3 | 9 PULLMAN | Unverified | - | • |
| 25-15-303-034-0000 | 10754 S INDIANA AVE | Owned by City | - | RS-3 | 9 ROSELAND | Unverified | - | • |
| 25-15-310-039-0000 | 10831 S MICHIGAN AVE | Owned by City | - | B3-2 | 9 ROSELAND | Verified | | 4/1/2002 - |
| 25-28-206-020-0000 | 11941 S PERRY AVE | Owned by City | - | RS-3 | 9 WEST PULLMAN | Verified | | 8/18/2010 - |
| 25-27-114-017-0000 | 35 E 120TH ST | Owned by City | - | RS-3 | 9 WEST PULLMAN | Verified | | 6/27/2005 - |
| 25-10-317-035-0000 | 10122 S INDIANA AVE | Owned by City | - | RS-3 | 9 ROSELAND | Unverified | - | - |
| 25-22-304-008-0000 | 11579 S MICHIGAN AVE | Owned by City | - | C1-1 | 9 WEST PULLMAN | Unverified | - | - |
| 25-15-118-032-0000 | 10631 S STATE ST | Owned by City | - | RS-3 | 9 ROSELAND | Verified | | 8/30/2005 - |
| 25-28-415-005-0000 | 12315 S EDBROOKE AVE | Owned by City | - | RS-2 | 9 WEST PULLMAN | Unverified | - | - |
| 25-28-415-009-0000 | 12329 S EDBROOKE AVE | Owned by City | - | RS-2 | 9 WEST PULLMAN | Unverified | - | - |
| 25-22-301-005-0000 | 11517 S MICHIGAN AVE | Owned by City | - | C1-1 | 9 WEST PULLMAN | Unverified | - | - |
| 25-22-303-061-0000 | 372 E KENSINGTON AVE | Owned by City | - | B3-1 | 9 WEST PULLMAN | Unverified | - | - |
| 25-22-304-025-0000 | 165 E KENSINGTON AVE | Owned by City | - | RS-3 | 9 WEST PULLMAN | Unverified | - | - |
| 25-15-119-056-0000 | 10562 S MICHIGAN AVE | Owned by City | - | RS-3 | 9 ROSELAND | Unverified | - | • |
| 25-34-106-021-0000 | 13007 S EBERHART AVE | Owned by City | - | C2-1 | 9 RIVERDALE | Unverified | - | - |
| 25-22-321-002-0000 | 11837 S MICHIGAN AVE | Owned by City | - | B3-2 | 9 WEST PULLMAN | Unverified | - | - |
| 25-15-311-038-0000 | 10853 S EDBROOKE AVE | Owned by City | - | RS-3 | 9 ROSELAND | Unverified | - | - |
| 25-15-321-012-0000 | 11026 S MICHIGAN AVE | Owned by City | - | B1-3 | 9 ROSELAND | Unverified | - | - |
| 25-09-422-013-0000 | 10139 S PERRY AVE | Owned by City | - | RS-2 | 9 ROSELAND | Unverified | - | - |
| 25-10-308-011-0000 | 15 E 100TH ST | Owned by City | - | RS-3 | 9 ROSELAND | Unverified | - | - |
| 25-10-323-048-0000 | 28 E 103RD ST | Owned by City | - | B3-1 | 9 ROSELAND | Unverified | - | - |
| 25-10-324-001-0000 | 10205 S MICHIGAN AVE | Owned by City | - | C1-1 | 9 ROSELAND | Unverified | - | - |
| 25-15-323-010-0000 | 11029 S EDBROOKE AVE | Owned by City | - | RT-4 | 9 ROSELAND | Unverified | - | - |
| 25-22-101-023-0000 | 24 E 112TH ST | Owned by City | - | B1-2 | 9 ROSELAND | Unverified | - | - |
| 25-22-112-010-0000 | 11341 S MICHIGAN AVE | Owned by City | | RS-3 | 9 ROSELAND | Unverified | - | - |
| 25-22-112-011-0000 | 11343 S MICHIGAN AVE | Owned by City | - | RS-3 | 9 ROSELAND | Unverified | - | - |
| 25-22-112-026-0000 | 11421 S MICHIGAN AVE | Owned by City | - | B3-2 | 9 ROSELAND | Unverified | - | - |
| 25-22-113-015-0000 | 11341 S EDBROOKE AVE | Owned by City | - | RS-3 | 9 ROSELAND | Unverified | - | - |
| 25-22-307-023-0000 | 11616 S MICHIGAN AVE | Owned by City | - | C1-1 | 9 WEST PULLMAN | Unverified | - | - |
| 25-22-313-027-0000 | 11742 S MICHIGAN AVE | Owned by City | - | B3-1 | 9 WEST PULLMAN | Unverified | - | - |
| 25-14-101-031-0000 | 10400 S MARYLAND AVE | Owned by City | _ | RS-3 | 9 PULLMAN | Unverified | - | - |
| 25-09-311-013-0000 | 10047 S LOWE AVE | Owned by City | | RS-2 | 9 WASHINGTON HEIGHTS | Unverified | _ | _ |
| 25-15-310-043-0000 | 10813 S MICHIGAN AVE | Owned by City | | B3-2 | 9 ROSELAND | Unverified | _ | - |
| 25-28-414-020-0000 | 12336 S EDBROOKE AVE | Owned by City | - | RS-2 | 9 WEST PULLMAN | Unverified | _ | _ |
| 25-34-312-016-0000 | 13633 S INDIANA AVE | Owned by City | _ | B3-1 | 9 RIVERDALE | Unverified | - | - |
| 25-34-115-032-0000 | 13340 S RIVERDALE AVE | Owned by City | _ | RS-3 | 9 RIVERDALE | Unverified | - | - |
| | | | | | | | | |
| | | | | | | | | |

| 25-34-404-014-0000 | 13416 S CORLISS AVE | Owned by City | - | RS-2 | 9 RIVERDALE | Unverified | - | - |
|--------------------|-------------------------------------|---------------|---|--------------|----------------------|--------------------|---|---|
| 25-34-103-030-0000 | 13300 S DR MARTIN LUTHER KING JR DR | Owned by City | - | RS-2 | 9 RIVERDALE | Partially Verified | - | - |
| 25-34-312-073-0000 | 213 E 136TH PL | Owned by City | - | RS-2 | 9 RIVERDALE | Partially Verified | - | - |
| 25-10-309-057-0000 | 10048 S MICHIGAN AVE | Owned by City | - | C1-1 | 9 ROSELAND | Partially Verified | = | - |
| 25-34-407-007-0000 | 13425 S MARYLAND AVE | Owned by City | - | RS-2 | 9 RIVERDALE | Unverified | - | - |
| 25-15-310-011-0000 | 10833 S MICHIGAN AVE | Owned by City | _ | B3-2 | 9 ROSELAND | Unverified | _ | _ |
| 25-34-408-005-0000 | 919 E 134TH ST | Owned by City | | RS-2 | 9 RIVERDALE | Unverified | | |
| | | | | | | | | |
| 25-34-309-025-0000 | 356 E 136TH ST | Owned by City | - | RS-2 | 9 RIVERDALE | Partially Verified | - | - |
| 25-22-306-012-0000 | 333 E KENSINGTON AVE | Owned by City | - | B3-1 | 9 WEST PULLMAN | Unverified | - | - |
| 25-34-408-015-0000 | 957 E 134TH ST | Owned by City | - | RS-2 | 9 RIVERDALE | Unverified | - | - |
| 25-28-204-024-0000 | 11918 S LA SALLE ST | Owned by City | - | RS-3 | 9 WEST PULLMAN | Unverified | - | - |
| 25-34-404-003-0000 | 13409 S EVANS AVE | Owned by City | - | RS-2 | 9 RIVERDALE | Unverified | - | - |
| 25-34-304-002-0000 | 13400 S ST LAWRENCE AVE | Owned by City | - | M1-1 | 9 RIVERDALE | Unverified | - | - |
| 25-34-403-035-0000 | 636 E 134TH PL | Owned by City | - | RS-2 | 9 RIVERDALE | Unverified | - | - |
| 25-34-403-005-0000 | 621 E 134TH ST | Owned by City | _ | RS-2 | 9 RIVERDALE | Unverified | - | _ |
| 25-15-203-031-0000 | 625 E 103RD ST | Owned by City | _ | B3-1 | 9 ROSELAND | Unverified | _ | _ |
| | | Owned by City | | B3-2 | 9 ROSELAND | Unverified | | |
| 25-22-106-013-0000 | 31 E 112TH PL | | - | | | | - | - |
| 25-27-114-018-0000 | 39 E 120TH PL | Owned by City | - | RS-3 | 9 WEST PULLMAN | Unverified | - | - |
| 25-22-310-021-0000 | 147 E 117TH ST | Owned by City | - | RS-3 | 9 WEST PULLMAN | Partially Verified | - | - |
| 25-15-318-005-0000 | 10911 S MICHIGAN AVE | Owned by City | - | B3-2 | 9 ROSELAND | Unverified | - | - |
| 25-03-422-002-0000 | 9311 S LYON AVE | Owned by City | - | RS-3 | 9 CHATHAM | Partially Verified | - | - |
| 25-34-406-026-0000 | 13430 S MARYLAND AVE | Owned by City | - | RS-2 | 9 RIVERDALE | Unverified | - | - |
| 25-34-301-011-0000 | 349 E 134TH ST | Owned by City | - | RS-2 | 9 RIVERDALE | Unverified | - | - |
| 25-34-308-007-0000 | 13569 S INDIANA AVE | Owned by City | - | B3-1 | 9 RIVERDALE | Unverified | - | - |
| 25-27-115-018-0000 | 12048 S EDBROOKE AVE | Owned by City | - | RS-3 | 9 WEST PULLMAN | Unverified | - | - |
| 25-15-302-037-0000 | 10709 S MICHIGAN AVE | Owned by City | - | B3-2 | 9 ROSELAND | Unverified | - | - |
| 25-15-218-056-0000 | 10500 S CORLISS AVE | Owned by City | _ | RS-3 | 9 PULLMAN | Partially Verified | _ | _ |
| 25-15-321-017-0000 | 11034 S WABASH AVE | Owned by City | _ | B3-2 | 9 ROSELAND | Unverified | _ | _ |
| | | | | | | | | |
| 25-15-322-004-0000 | 11017 S MICHIGAN AVE | Owned by City | - | B1-3 | 9 ROSELAND | Unverified | - | - |
| 25-34-301-014-0000 | 13423 S FOREST AVE | Owned by City | - | RS-2 | 9 RIVERDALE | Unverified | - | - |
| 25-34-406-018-0000 | 13420 S MARYLAND AVE | Owned by City | - | RS-2 | 9 RIVERDALE | Unverified | = | - |
| 25-34-403-006-0000 | 625 E 134TH ST | Owned by City | - | RS-2 | 9 RIVERDALE | Unverified | - | - |
| 25-22-106-017-0000 | 10 E 113TH ST | Owned by City | - | B3-2 | 9 ROSELAND | Unverified | = | - |
| 25-34-300-012-0000 | 251 E 134TH ST | Owned by City | - | RS-2 | 9 RIVERDALE | Unverified | - | - |
| 25-34-408-003-0000 | 911 E 134TH ST | Owned by City | - | RS-2 | 9 RIVERDALE | Unverified | - | - |
| 25-15-302-013-0000 | 10749 S MICHIGAN AVE | Owned by City | _ | B3-2 | 9 ROSELAND | Partially Verified | _ | _ |
| 25-34-300-013-0000 | 257 E 134TH ST | Owned by City | | RS-2 | 9 RIVERDALE | Unverified | | |
| | 13431 S MARYLAND AVE | | | RS-2 | | Unverified | | |
| 25-34-407-015-0000 | | Owned by City | - | | 9 RIVERDALE | | - | - |
| 25-34-403-040-0000 | 656 E 134TH PL | Owned by City | - | RS-2 | 9 RIVERDALE | Unverified | - | - |
| 25-22-314-006-0000 | 11757 S MICHIGAN AVE | Owned by City | - | B3-1 | 9 WEST PULLMAN | Unverified | - | - |
| 25-22-321-046-0000 | 126 E 119TH ST | Owned by City | - | RS-3 | 9 WEST PULLMAN | Unverified | - | - |
| 25-34-103-029-0000 | 13312 S DR MARTIN LUTHER KING JR DR | Owned by City | - | RS-2 | 9 RIVERDALE | Partially Verified | - | - |
| 25-34-403-023-0000 | 729 E 134TH ST | Owned by City | - | RS-2 | 9 RIVERDALE | Unverified | - | - |
| 25-34-101-022-0000 | 226 E 134TH ST | Owned by City | - | RS-2 | 9 RIVERDALE | Unverified | - | - |
| 25-22-318-022-0000 | 34 E 118TH PL | Owned by City | _ | RS-3 | 9 WEST PULLMAN | Unverified | - | _ |
| 25-34-407-003-0000 | 13409 S MARYLAND AVE | Owned by City | _ | RS-2 | 9 RIVERDALE | Partially Verified | _ | _ |
| 25-34-403-034-0000 | | | _ | RS-2 | 9 RIVERDALE | Unverified | | |
| | 632 E 134TH PL | Owned by City | - | | | | - | - |
| 25-34-404-018-0000 | 13432 S CORLISS AVE | Owned by City | - | RS-2 | 9 RIVERDALE | Unverified | - | - |
| 25-34-302-016-0000 | 426 E 134TH PL | Owned by City | - | M1-1 | 9 RIVERDALE | Unverified | - | - |
| 25-34-312-050-0000 | 305 E 137TH ST | Owned by City | - | RS-2 | 9 RIVERDALE | Unverified | = | - |
| 25-34-310-002-0000 | 13615 S INDIANA AVE | Owned by City | - | B3-1 | 9 RIVERDALE | Unverified | - | - |
| 25-34-407-011-0000 | 13431 S MARYLAND AVE | Owned by City | - | RS-2 | 9 RIVERDALE | Unverified | = | - |
| 25-34-406-008-0000 | 13429 S CORLISS AVE | Owned by City | - | RS-2 | 9 RIVERDALE | Unverified | = | - |
| 25-34-403-014-0000 | 657 E 134TH ST | Owned by City | - | RS-2 | 9 RIVERDALE | Unverified | - | - |
| 25-27-126-030-0000 | 12204 S MICHIGAN AVE | Owned by City | _ | RS-3 | 9 WEST PULLMAN | Unverified | _ | _ |
| 25-34-308-011-0000 | 231 E 135TH PL | | _ | RS-2 | 9 RIVERDALE | Unverified | | |
| | | Owned by City | - | | | | - | - |
| 25-27-126-041-0000 | 12208 S MICHIGAN AVE | Owned by City | - | RS-3 | 9 WEST PULLMAN | Unverified | - | - |
| 25-34-403-002-0000 | 609 E 134TH ST | Owned by City | - | RS-2 | 9 RIVERDALE | Unverified | - | - |
| 25-03-404-026-0000 | 411 E 91ST PL | Owned by City | - | RS-2 | 9 CHATHAM | Unverified | - | - |
| 25-34-301-015-0000 | 13427 S FOREST AVE | Owned by City | - | RS-2 | 9 RIVERDALE | Unverified | = | - |
| 25-09-312-020-0000 | 10018 S PARNELL AVE | Owned by City | - | RS-2 | 9 WASHINGTON HEIGHTS | Partially Verified | - | - |
| 25-09-328-010-0000 | 10200 S PARNELL AVE | Owned by City | - | RS-2 | 9 WASHINGTON HEIGHTS | Unverified | - | - |
| 25-03-404-018-0000 | 448 E 92ND ST | Owned by City | - | RS-2 | 9 CHATHAM | Unverified | = | - |
| 25-22-110-012-0000 | 31 E 113TH PL | Owned by City | - | B3-2 | 9 ROSELAND | Unverified | - | - |
| 25-22-306-002-0000 | 305 E KENSINGTON AVE | Owned by City | _ | B3-1 | 9 WEST PULLMAN | Partially Verified | = | _ |
| 25-22-103-041-0000 | 11117 S EDBROOKE AVE | Owned by City | _ | RT-4 | 9 ROSELAND | Partially Verified | _ | _ |
| 25-27-111-007-0000 | 12021 S INDIANA AVE | Owned by City | | | 9 WEST PULLMAN | | | |
| | | | - | RS-3 | | Unverified | - | - |
| 25-34-403-004-0000 | 617 E 134TH ST | Owned by City | - | RS-2 | 9 RIVERDALE | Unverified | - | - |
| 25-15-109-007-0000 | 10353 S MICHIGAN AVE | Owned by City | - | C1-1 | 9 ROSELAND | Unverified | - | - |
| 25-15-317-024-0000 | 10912 S MICHIGAN AVE | Owned by City | - | B3-2 | 9 ROSELAND | Unverified | - | - |
| 25-09-427-041-0000 | 126 W 103RD ST | Owned by City | - | B3-1 | 9 ROSELAND | Unverified | - | - |
| 25-34-310-007-0000 | 227 E 136TH ST | Owned by City | - | RS-2 | 9 RIVERDALE | Unverified | - | - |
| 25-34-406-012-0000 | 13449 S CORLISS AVE | Owned by City | - | RS-2 | 9 RIVERDALE | Unverified | - | - |
| 25-28-203-004-0000 | 217 W 119TH ST | Owned by City | - | B1-1 | 9 WEST PULLMAN | Unverified | = | - |
| 25-34-403-041-0000 | 658 E 134TH PL | Owned by City | - | RS-2 | 9 RIVERDALE | Unverified | - | - |
| 25-34-310-054-0000 | 328 E 136TH PL | Owned by City | - | RS-2 | 9 RIVERDALE | Unverified | _ | _ |
| 25-34-310-053-0000 | 324 E 136TH PL | | _ | RS-2 | 9 RIVERDALE | Unverified | | |
| | | Owned by City | - | | | | - | - |
| 25-09-328-011-0000 | 10202 S PARNELL AVE | Owned by City | - | RS-2 | 9 WASHINGTON HEIGHTS | Unverified | - | - |
| 25-34-406-013-0000 | 13400 S MARYLAND AVE | Owned by City | - | RS-2 | 9 RIVERDALE | Unverified | - | - |
| 25-34-408-013-0000 | 951 E 134TH ST | Owned by City | - | RS-2 | 9 RIVERDALE | Unverified | - | - |
| 25-34-404-002-0000 | 13405 S EVANS AVE | Owned by City | - | RS-2 | 9 RIVERDALE | Unverified | - | - |
| 25-22-112-005-0000 | 11323 S MICHIGAN AVE | Owned by City | - | B3-2 | 9 ROSELAND | Unverified | - | - |
| 25-22-314-004-0000 | 11747 S MICHIGAN AVE | Owned by City | - | B3-1 | 9 WEST PULLMAN | Unverified | = | - |
| 25-15-310-042-0000 | 10811 S MICHIGAN AVE | Owned by City | - | B3-2 | 9 ROSELAND | Unverified | - | - |
| 25-34-101-020-0000 | 13336 S PRAIRIE AVE | Owned by City | - | RM-5 | 9 RIVERDALE | Partially Verified | _ | _ |
| 25-34-404-016-0000 | 13424 S CORLISS AVE | Owned by City | _ | RS-2 | 9 RIVERDALE | Unverified | _ | _ |
| | | | | RS-2 RS-2 | | | _ | - |
| 25-34-310-022-0000 | 313 E 136TH ST | Owned by City | - | | 9 RIVERDALE | Unverified | - | - |
| 25-28-205-022-0000 | 11949 S LA SALLE ST | Owned by City | - | RS-3 | 9 WEST PULLMAN | Unverified | - | - |
| 25-15-119-039-0000 | 46 E 107TH ST | Owned by City | - | B1-1 | 9 ROSELAND | Unverified | - | - |
| 25-27-116-017-0000 | 12052 S INDIANA AVE | Owned by City | - | RS-3 | 9 WEST PULLMAN | Unverified | - | - |
| 25-34-407-005-0000 | 13417 S MARYLAND AVE | Owned by City | - | RS-2 | 9 RIVERDALE | Unverified | - | - |
| 25-34-406-004-0000 | 13413 S CORLISS AVE | Owned by City | - | RS-2 | 9 RIVERDALE | Unverified | - | - |
| 25-33-202-002-0000 | 13340 S INDIANA AVE | Owned by City | - | M1-1 | 9 RIVERDALE | Unverified | - | - |
| 25-34-102-010-0000 | 13304 S CALUMET AVE | Owned by City | - | RS-2 | 9 RIVERDALE | Unverified | - | _ |
| 25-27-126-029-0000 | 12200 S MICHIGAN AVE | Owned by City | _ | RS-3 | 9 WEST PULLMAN | Unverified | _ | _ |
| 25-27-126-029-0000 | 915 E 134TH ST | Owned by City | _ | RS-2 | 9 RIVERDALE | Unverified | _ | |
| | | | - | | | | - | - |
| 25-34-102-011-0000 | 13310 S CALUMET AVE | Owned by City | - | RS-2 | 9 RIVERDALE | Unverified | - | - |
| 25-34-404-019-0000 | 13436 S CORLISS AVE | Owned by City | - | RS-2 | 9 RIVERDALE | Unverified | - | - |
| 25-22-306-016-0000 | 343 E KENSINGTON AVE | Owned by City | - | B3-1 | 9 WEST PULLMAN | Unverified | - | - |
| 25-34-308-006-0000 | 13569 S INDIANA AVE | Owned by City | - | B3-1 | 9 RIVERDALE | Unverified | - | - |
| 25-34-300-014-0000 | 261 E 134TH ST | Owned by City | - | RS-2 | 9 RIVERDALE | Partially Verified | - | - |
| 23-34-300-014-0000 | | | | | | | | |

| 25-22-106-034-0000 | | | | | | | | |
|-------------------------------------------------------------------------------------------------------------------------------------------------------------------------------------------------------------------------------------------------------------------------------------------------------------------------------------------------------------------------------------------------------------------------------------------------------------------------------------------------------------------------------------------------------------------------------------------------------------------------------------------------------------------------------------------------------------------------------------------------------------------------------------------------------------------------------------------------------------------------------------------------------------------------------------------------|--------------------------------------------------------------------------------------------------------------------------------------------------------------------------------------------------------------------------------------------------------------------------------------------------------------------------------------------------------------------------------------------------------------------------------------------------------------------------------------------------------------------------------------------------------------------------------------------------------------------------------------------------------------------------------------------------------------------------------------------------------------------------------------------------------------------------------------------------------------------------------------------------------------------------------------------------------------------------------------------------------------------------------------------------------------------------------------------------------------------------------------------------------------------------------------------------------------------------------------------------------------------------------------------------------------------------------------------------------------------------------------------------------------------------------------------------------------------------------------------------------------------------------------------------------------------------------------------------------------------------------------------------------------------------------------------------------------------------------------------------------------------------------------------------------------------------------------------------------------------------------------------------------------------------------------------------------------------------------------------------------------------------------------------------------------------------------------------------------------------------------|--------------------------------------------------------------------------------------------------------------------------------------------------------------------------------------------------------------------------------------------------------------------------------------------------------------------------------------------------------------------------------------------------------------------------------------------------------------------------------------------------------------------------------------------------------------------------------------------------------------------------------------------------------------------------------------------------------------------------------------------------------------------------------------------------------------------------------------------------------------------------------------------------------------------------------------------------------------------------------------------------------------------------------------------------------------------------------------------------------------------------------------------------------------------------------------------------------------------------------------------------------------------------------------------------------------------------------------------------------------------------------------------------------------------------------------------------------------------------------------------------------------------------------------------------------------------------------------------------------------------------------------------------------------------------------------------------------------------------------------------------------------------------------------------------------------------------------------------------------------------------------------------------------------------------------------------------------------------------------------------------------------------------------------------------------------------------------------------------------------------------------|----------------------------|----------------------------------------------------------------------------------------------------------------------------------------------------------------------------------------------------------------------------------------------------------------------------------------------------------------------------------------------------------------------------------------------------------------------------------------------------------------------------------------------------------------------|--------------------------------------------------------------------------------------------------------------------------------------------------------------------------------------------------------------------------------------------------------------------------------------------------------------------------------------------------------------------------------------------------------------------------------------------------------------------------------------------------------------------------------------------------------------------------------------------------------------------------------------------------------------------------------------------------------------------------------------------------------------------------------------------------------------------------------------------------------------------------------------------------------------------------------------------------------------------------------------------------------------------------------------------------------------------------------------------------------------------------------------------------------------------------------------------------------------------------------------------------------------------------------------------------------------------------------------------------------------------------------------------------------------------------------------------------------------------------------------------------------------------------------------------------------------------------------------------------------------------------------------------------------------------------------------------------------------------------------------------------------------------------------------------------------------------------------------------------------------------------------------------------------------------------------------------------------------------------------------------------------------------------------------------------------------------------------------------------------------------------------|--------------------------------------------------------------------------------------------------------------------------------------------------------------------------------------------------------------------------------------------------------------------------------------------------------------------------------------------------------------------------------------------------------------------------------------------------------------------------------------------------------------------------------------------------------------------------------------------------------------------------------------------------------------------------------------------------------------------------------------------------------------------------------------------------------------------------------------------------------------------------------------------------------------------------------------------------------------------------------------------------------------------------------------------------------------------------------------------------------------------------------------------------------------------------------------------------------------------------------------------------------------------------------------------------------------------------------------------------------------------------------------------------------------------------------------------------------------------------------------------------------------------------------------------------------------------------------------------------------------------------------------------------------------------------------------------------------------------------------------------------------------------------------------------------------------------------------------------------------------------------------------------------------------------------------------------------------------------------------------------------------------------------------------------------------------------------------------------------------------------------------|-----------------------------------------|-----------------------|
| | 11254 S MICHIGAN AVE | Owned by City | - | B1-3 | 9 ROSELAND | Unverified | - | - |
| 25-22-110-024-0000 | 11340 S MICHIGAN AVE | Owned by City | - | B3-2 | 9 ROSELAND | Unverified | - | - |
| 25-34-312-075-0000 | 13701 S LEYDEN AVE | Owned by City | - | B3-1 | 9 RIVERDALE | Partially Verified | - | - |
| 25-34-406-017-0000 | 13416 S MARYLAND AVE | Owned by City | - | RS-2 | 9 RIVERDALE | Unverified | _ | _ |
| 25-27-129-037-0000 | 41 E 122ND PL | Owned by City | - | RS-3 | 9 WEST PULLMAN | Unverified | _ | _ |
| 25-34-404-005-0000 | 13417 S EVANS AVE | | | RS-2 | 9 RIVERDALE | Unverified | | |
| | | Owned by City | - | | | | - | - |
| 25-34-116-013-0000 | 13276 S VERNON AVE | Owned by City | - | RS-3 | 9 RIVERDALE | Unverified | - | - |
| 25-34-314-023-0000 | 549 E 134TH ST | Owned by City | - | M1-1 | 9 RIVERDALE | Unverified | - | - |
| 25-34-403-010-0000 | 641 E 134TH ST | Owned by City | - | RS-2 | 9 RIVERDALE | Unverified | - | - |
| 25-22-310-019-0000 | 143 E 117TH ST | Owned by City | - | RS-3 | 9 WEST PULLMAN | Unverified | - | - |
| 25-34-102-029-0000 | 306 E 134TH ST | Owned by City | - | RS-2 | 9 RIVERDALE | Unverified | = | - |
| 25-34-403-012-0000 | 649 E 134TH ST | Owned by City | - | RS-2 | 9 RIVERDALE | Unverified | - | - |
| 25-15-301-031-0000 | 10752 S MICHIGAN AVE | Owned by City | - | B3-2 | 9 ROSELAND | Unverified | - | - |
| 25-15-309-021-0000 | 10814 S MICHIGAN AVE | Owned by City | _ | B3-2 | 9 ROSELAND | Unverified | _ | _ |
| 25-15-310-002-0000 | 10805 S MICHIGAN AVE | Owned by City | _ | B3-2 | 9 ROSELAND | Unverified | _ | _ |
| | | | | | 9 CHATHAM | | | |
| 25-03-425-033-0000 | 9375 S BURNSIDE AVE | Owned by City | - | RS-3 | | Unverified | - | - |
| 25-28-219-004-0000 | 12109 S YALE AVE | Owned by City | - | RS-2 | 9 WEST PULLMAN | Unverified | - | - |
| 25-34-406-003-0000 | 13409 S CORLISS AVE | Owned by City | - | RS-2 | 9 RIVERDALE | Unverified | - | - |
| 25-27-111-011-0000 | 12002 S PRAIRIE AVE | Owned by City | - | RS-3 | 9 WEST PULLMAN | Unverified | - | - |
| 25-22-306-014-0000 | 339 E KENSINGTON AVE | Owned by City | - | B3-1 | 9 WEST PULLMAN | Unverified | - | - |
| 25-15-107-017-0000 | 10354 S WABASH AVE | Owned by City | - | RS-3 | 9 ROSELAND | Partially Verified | - | - |
| 25-27-112-020-0000 | 12008 S CALUMET AVE | Owned by City | - | RS-3 | 9 WEST PULLMAN | Unverified | - | - |
| 25-22-308-012-0000 | 119 E 116TH ST | Owned by City | _ | RS-3 | 9 WEST PULLMAN | Unverified | _ | _ |
| 25-22-314-036-0000 | 11738 S INDIANA AVE | Owned by City | _ | RS-3 | 9 WEST PULLMAN | Unverified | _ | _ |
| | | | | | | | | |
| 25-34-308-005-0000 | 13565 S INDIANA AVE | Owned by City | - | B3-1 | 9 RIVERDALE | Unverified | - | - |
| 25-22-109-009-0000 | 23 E 113TH ST | Owned by City | - | B3-2 | 9 ROSELAND | Unverified | - | - |
| 25-34-312-039-0000 | 300 E 137TH ST | Owned by City | - | RS-2 | 9 RIVERDALE | Unverified | - | - |
| 25-34-403-045-0000 | 712 E 134TH PL | Owned by City | - | RS-2 | 9 RIVERDALE | Unverified | - | - |
| 25-22-304-013-0000 | 125 E KENSINGTON AVE | Owned by City | - | RS-3 | 9 WEST PULLMAN | Unverified | - | - |
| 25-34-314-021-0000 | 549 E 134TH ST | Owned by City | - | M1-1 | 9 RIVERDALE | Unverified | _ | - |
| 25-09-303-001-0000 | 9901 S LOWE AVE | Owned by City | | RS-2 | 9 WASHINGTON HEIGHTS | Unverified | _ | |
| 25-22-107-025-0000 | 11238 S EDBROOKE AVE | Owned by City | _ | B1-3 | 9 ROSELAND | Unverified | _ | |
| | | | - | | | | - | - |
| 25-27-115-019-0000 | 12048 S EDBROOKE AVE | Owned by City | - | RS-3 | 9 WEST PULLMAN | Unverified | - | - |
| 25-34-103-006-0000 | 13327 S CALUMET AVE | Owned by City | - | RS-2 | 9 RIVERDALE | Unverified | - | - |
| 25-34-406-014-0000 | 13404 S MARYLAND AVE | Owned by City | - | RS-2 | 9 RIVERDALE | Unverified | - | - |
| 25-34-305-009-0000 | 343 E 134TH PL | Owned by City | - | RS-2 | 9 RIVERDALE | Unverified | - | - |
| 25-15-303-012-0000 | 10725 S EDBROOKE AVE | Owned by City | - | RS-3 | 9 ROSELAND | Partially Verified | - | - |
| 25-34-312-009-0000 | 13725 S LEYDEN AVE | Owned by City | _ | B3-1 | 9 RIVERDALE | Partially Verified | _ | _ |
| | | | _ | RS-3 | 9 RIVERDALE | Unverified | | |
| 25-34-114-005-0000 | 13320 S ST LAWRENCE AVE | Owned by City | - | | | | - | - |
| 25-34-103-014-0000 | 13336 S DR MARTIN LUTHER KING JR DR | Owned by City | - | RS-2 | 9 RIVERDALE | Unverified | - | - |
| 25-34-403-008-0000 | 633 E 134TH ST | Owned by City | - | RS-2 | 9 RIVERDALE | Unverified | - | - |
| 25-34-403-007-0000 | 629 E 134TH ST | Owned by City | - | RS-2 | 9 RIVERDALE | Unverified | - | - |
| 25-22-306-077-0000 | 381 E KENSINGTON AVE | Owned by City | - | B3-1 | 9 WEST PULLMAN | Unverified | - | - |
| 25-15-301-024-0000 | 10728 S MICHIGAN AVE | Owned by City | - | B3-2 | 9 ROSELAND | Unverified | _ | _ |
| 25-22-306-015-0000 | 341 E KENSINGTON AVE | Owned by City | _ | B3-1 | 9 WEST PULLMAN | Unverified | _ | _ |
| 25-34-407-010-0000 | 13431 S MARYLAND AVE | Owned by City | _ | RS-2 | 9 RIVERDALE | Unverified | _ | _ |
| | | | _ | RS-3 | | Unverified | | |
| 25-27-116-019-0000 | 12056 S INDIANA AVE 613 E 134TH ST | Owned by City | - | RS-2 | 9 WEST PULLMAN 9 RIVERDALE | | - | - |
| 25-34-403-003-0000 25-22-312-061-0000 | 11622 S FRONT AVE | Owned by City | - | M1-1 | | Unverified | - | - |
| | | Owned by City | - | | 9 WEST PULLMAN | Partially Verified | - | - |
| 25-34-103-011-0000 | 13320 S DR MARTIN LUTHER KING JR DR | Owned by City | - | RS-2 | 9 RIVERDALE | Unverified | - | - |
| 25-27-111-012-0000 | 12006 S PRAIRIE AVE | Owned by City | - | RS-3 | 9 WEST PULLMAN | Unverified | - | - |
| 25-34-403-033-0000 | 628 E 134TH PL | Owned by City | - | RS-2 | 9 RIVERDALE | Unverified | - | - |
| 25-22-308-011-0000 | 117 E 116TH ST | Owned by City | - | RS-3 | 9 WEST PULLMAN | Unverified | - | - |
| 25-09-330-010-0000 | 446 W 102ND PL | Owned by City | - | RS-2 | 9 WASHINGTON HEIGHTS | Unverified | = | - |
| 25-22-321-045-0000 | 126 E 119TH ST | Owned by City | - | RS-3 | 9 WEST PULLMAN | Unverified | - | - |
| 25-27-116-018-0000 | 12054 S INDIANA AVE | Owned by City | - | RS-3 | 9 WEST PULLMAN | Unverified | - | - |
| 25-22-307-006-0000 | 15 E 116TH ST | Owned by City | - | RS-3 | 9 WEST PULLMAN | Unverified | _ | _ |
| 25-34-111-012-0000 | 13258 S FORRESTVILLE AVE | Owned by City | _ | RS-3 | 9 RIVERDALE | Unverified | _ | _ |
| 25-15-302-011-0000 | 10739 S MICHIGAN AVE | Owned by City | _ | B3-2 | 9 ROSELAND | Unverified | _ | _ |
| 25-15-322-007-0000 | 11029 S MICHIGAN AVE | | _ | B1-3 | 9 ROSELAND | Unverified | | |
| | | Owned by City | - | | | | - | - |
| 25-34-112-008-0000 | 13236 S ST LAWRENCE AVE | Owned by City | - | RS-3 | 9 RIVERDALE | Partially Verified | - | - |
| 25-22-308-010-0000 | 115 E 116TH ST | Owned by City | - | | | | | |
| | | | | B3-1 | 9 WEST PULLMAN | Unverified | - | - |
| 25-28-203-021-0000 | 11955 S YALE AVE | Owned by City | - | RS-3 | 9 WEST PULLMAN 9 WEST PULLMAN | Unverified | - | - |
| 25-28-203-021-0000 25-22-317-014-0000 | 11955 S YALE AVE 354 E 118TH ST | Owned by City Owned by City | - | | | | - | - |
| | | | - | RS-3 | 9 WEST PULLMAN | Unverified | - | - |
| 25-22-317-014-0000 25-22-107-032-0000 | 354 E 118TH ST | Owned by City Owned by City | - | RS-3 M1-1 | 9 WEST PULLMAN 9 WEST PULLMAN 9 ROSELAND | Unverified Partially Verified | - - - | - |
| 25-22-317-014-0000 25-22-107-032-0000 25-15-310-040-0000 | 354 E 118TH ST 11227 S MICHIGAN AVE 10809 S MICHIGAN AVE | Owned by City Owned by City Owned by City | - | RS-3 M1-1 B1-3 B3-2 | 9 WEST PULLMAN 9 WEST PULLMAN 9 ROSELAND 9 ROSELAND | Unverified Partially Verified Partially Verified Unverified | - - - - | - |
| 25-22-317-014-0000 25-22-107-032-0000 25-15-310-040-0000 25-15-302-024-0000 | 354 E 118TH ST 11227 S MICHIGAN AVE 10809 S MICHIGAN AVE 10720 S EDBROOKE AVE | Owned by City Owned by City Owned by City Owned by City | - | RS-3 M1-1 B1-3 B3-2 RS-3 | 9 WEST PULLMAN 9 WEST PULLMAN 9 ROSELAND 9 ROSELAND 9 ROSELAND | Unverified Partially Verified Partially Verified Unverified Partially Verified | - · · · · · · · · · · · · · · · · · · · | - |
| 25-22-317-014-0000 25-22-107-032-0000 25-15-310-040-0000 25-15-302-024-0000 25-28-203-008-0000 | 354 E 118TH ST 11227 S MICHIGAN AVE 10809 S MICHIGAN AVE 10720 S EDBROOKE AVE 207 W 119TH ST | Owned by City Owned by City Owned by City Owned by City Owned by City | - | RS-3 M1-1 B1-3 B3-2 RS-3 RS-2 | 9 WEST PULLMAN 9 WEST PULLMAN 9 ROSELAND 9 ROSELAND 9 ROSELAND 9 WEST PULLMAN | Unverified Partially Verified Partially Verified Unverified Partially Verified Unverified | - | - - - - - |
| 25-22-317-014-0000 25-22-107-032-0000 25-15-310-040-0000 25-15-302-024-0000 25-28-203-008-0000 25-34-404-015-0000 | 354 E 118TH ST 11227 5 MICHIGAN AVE 10809 S MICHIGAN AVE 10720 S EDBROOKE AVE 207 W 119TH ST 13420 S CORLISS AVE | Owned by City Owned by City Owned by City Owned by City Owned by City Owned by City | - | RS-3 M1-1 B1-3 B3-2 RS-3 RS-2 RS-2 | 9 WEST PULLMAN 9 WEST PULLMAN 9 ROSELAND 9 ROSELAND 9 ROSELAND 9 WEST PULLMAN 9 RIVERDALE | Unverified Partially Verified Partially Verified Unverified Partially Verified Unverified Unverified Unverified | - | - |
| 25-22-317-014-0000 25-22-107-032-0000 25-15-310-040-0000 25-15-302-024-0000 25-28-203-008-0000 25-34-404-015-0000 25-22-319-008-0000 | 354 E 118TH ST 11227 5 MICHIGAN AVE 10809 5 MICHIGAN AVE 10720 S EDBROOKE AVE 207 W 119TH ST 13420 S CORUSS AVE 11821 S MICHIGAN AVE | Owned by City Owned by City Owned by City Owned by City Owned by City Owned by City Owned by City | - | RS-3 M1-1 B1-3 B3-2 RS-3 RS-2 RS-2 B3-2 | 9 WEST PULLMAN 9 WEST PULLMAN 9 ROSELAND 9 ROSELAND 9 ROSELAND 9 WEST PULLMAN 9 RIVERDALE 9 WEST PULLMAN | Unverified Partially Verified Partially Verified Unverified Partially Verified Unverified Unverified Partially Verified | | |
| 25-22-317-014-0000 25-22-107-032-0000 25-15-310-040-0000 25-15-302-024-0000 25-28-203-008-0000 25-34-404-015-0000 25-22-319-008-0000 25-10-308-013-0000 | 354 E 118TH ST 11227 5 MICHIGAN AVE 10809 S MICHIGAN AVE 10720 S EDBROOKE AVE 207 W 119TH ST 13420 S CORLISS AVE 11821 S MICHIGAN AVE 21 E 100TH ST | Owned by City | - | RS-3 M1-1 B1-3 B3-2 RS-3 RS-2 RS-2 RS-2 B3-2 RS-3 | 9 WEST PULLMAN 9 WEST PULLMAN 9 ROSELAND 9 ROSELAND 9 ROSELAND 9 ROSELAND 9 WEST PULLMAN 9 RIVERDALE 9 WEST PULLMAN 9 ROSELAND | Unverified Partially Verified Partially Verified Unverified Partially Verified Unverified Unverified Partially Verified Partially Verified | | |
| 25-22-317-014-0000 25-22-107-032-0000 25-15-310-040-0000 25-15-302-024-0000 25-28-203-008-0000 25-34-404-015-0000 25-22-319-008-0000 | 354 E 118TH ST 11227 5 MICHIGAN AVE 10809 5 MICHIGAN AVE 10720 S EDBROOKE AVE 207 W 119TH ST 13420 S CORUSS AVE 11821 S MICHIGAN AVE | Owned by City Owned by City Owned by City Owned by City Owned by City Owned by City Owned by City | - | RS-3 M1-1 B1-3 B3-2 RS-3 RS-2 RS-2 B3-2 | 9 WEST PULLMAN 9 WEST PULLMAN 9 ROSELAND 9 ROSELAND 9 ROSELAND 9 WEST PULLMAN 9 RIVERDALE 9 WEST PULLMAN | Unverified Partially Verified Partially Verified Unverified Partially Verified Unverified Unverified Partially Verified | | |
| 25-22-317-014-0000 25-22-107-032-0000 25-15-310-040-0000 25-15-302-024-0000 25-28-203-008-0000 25-34-404-015-0000 25-22-319-008-0000 25-10-308-013-0000 | 354 E 118TH ST 11227 5 MICHIGAN AVE 10809 S MICHIGAN AVE 10720 S EDBROOKE AVE 207 W 119TH ST 13420 S CORLISS AVE 11821 S MICHIGAN AVE 21 E 100TH ST | Owned by City | - - | RS-3 M1-1 B1-3 B3-2 RS-3 RS-2 RS-2 RS-2 B3-2 RS-3 | 9 WEST PULLMAN 9 WEST PULLMAN 9 ROSELAND 9 ROSELAND 9 ROSELAND 9 ROSELAND 9 WEST PULLMAN 9 RIVERDALE 9 WEST PULLMAN 9 ROSELAND | Unverified Partially Verified Partially Verified Unverified Partially Verified Unverified Unverified Partially Verified Partially Verified | | |
| 25-22-317-014-0000 25-22-107-032-0000 25-15-310-040-0000 25-15-302-024-0000 25-28-203-008-0000 25-34-404-015-0000 25-22-319-008-0000 25-10-308-013-0000 25-34-13-013-013-0000 25-34-312-066-0000 | 354 E 118TH ST 11227 S MICHIGAN AVE 10809 S MICHIGAN AVE 10720 S EDBROOKE AVE 207 W 119TH ST 13420 S CORLISS AVE 11821 S MICHIGAN AVE 21 E 100TH ST | Owned by City Owned by City | - - | RS-3 M1-1 B1-3 B3-2 RS-3 RS-2 RS-2 RS-2 RS-3 RS-2 | 9 WEST PULLMAN 9 WEST PULLMAN 9 ROSELAND 9 ROSELAND 9 ROSELAND 9 WEST PULLMAN 9 RIVERDALE 9 WEST PULLMAN 9 ROSELAND 9 RIVERDALE 9 RIVERDALE 9 RIVERDALE | Unverified Partially Verified Partially Verified Unverified Partially Verified Unverified Unverified Partially Verified Partially Verified Unverified | | |
| 25-22-317-014-0000 25-22-107-032-0000 25-15-310-040-0000 25-15-310-040-0000 25-28-203-008-0000 25-34-404-015-0000 25-22-319-008-0000 25-10-308-013-0000 25-34-103-013-0000 25-34-312-015-0000 25-34-312-015-0000 | 354 E 118TH ST 11227 5 MICHIGAN AVE 10809 5 MICHIGAN AVE 10720 S EDBROOKE AVE 207 W 119TH ST 13420 S CORLISS AVE 11821 5 MICHIGAN AVE 21 E 100TH ST 13330 5 DR MARTIN LUTHER KING JR DR 13765 S LEYDEN AVE | Owned by City Owned by City | - - | RS-3 M1-1 B1-3 B3-2 RS-3 RS-2 RS-2 RS-2 B3-2 RS-3 RS-2 B3-1 B3-1 | 9 WEST PULLMAN 9 WEST PULLMAN 9 ROSELAND 9 ROSELAND 9 ROSELAND 9 ROSELAND 9 WEST PULLMAN 9 RIVERDALE 9 WEST PULLMAN 9 RIVERDALE 9 RIVERDALE 9 RIVERDALE 9 RIVERDALE | Unverified Partially Verified Partially Verified Unverified Partially Verified Unverified Unverified Partially Verified Partially Verified Partially Verified Unverified Unverified Unverified Partially Verified Unverified | | |
| 25-22-317-014-0000 25-22-107-032-0000 25-15-310-040-0000 25-15-302-024-0000 25-28-203-008-0000 25-28-203-008-0000 25-22-319-008-0000 25-308-013-0000 25-34-112-066-0000 25-34-312-066-0000 25-34-116-019-0000 | 354 E 118TH ST 11227 S MICHIGAN AVE 10809 S MICHIGAN AVE 10720 S EDBROOKE AVE 207 W 119TH ST 13420 S CORLISS AVE 11821 S MICHIGAN AVE 21 E 100TH ST 13330 S DR MARTIN LUTHER KING JR DR 13765 S LEYDEN AVE 13363 S INDIANA AVE | Owned by City Owned by City | - - | RS-3 M1-1 B1-3 B3-2 RS-3 RS-2 RS-2 B3-2 RS-3 RS-2 B3-1 B3-1 RS-3 | 9 WEST PULLMAN 9 WEST PULLMAN 9 ROSELAND 9 ROSELAND 9 ROSELAND 9 WEST PULLMAN 9 RIVERDALE 9 WEST PULLMAN 9 ROSELAND 9 ROSELAND 9 RIVERDALE 9 RIVERDALE 9 RIVERDALE | Unverified Partially Verified Partially Verified Unverified Unverified Unverified Unverified Unverified Partially Verified Unverified Partially Verified Unverified Unverified Unverified Unverified Unverified Unverified Unverified | | |
| 25-22-317-014-0000 25-22-107-032-0000 25-15-310-040-0000 25-15-302-024-0000 25-28-203-008-0000 25-34-404-015-0000 25-22-319-008-0000 25-10-308-013-0000 25-34-310-308-013-0000 25-34-312-015-0000 25-34-312-015-0000 25-34-312-015-0000 25-34-312-015-0000 25-34-312-015-0000 | 354 E 118TH ST 11227 5 MICHIGAN AVE 10809 S MICHIGAN AVE 10720 S EDBROOKE AVE 207 W 119TH ST 13420 S CORUSS AVE 11821 S MICHIGAN AVE 21 E 100TH ST 13330 S DR MARTIN LUTHER KING JR DR 13765 S LEYDEN AVE 13635 S INDIANA AVE 215 W 119TH ST | Owned by City Owned by City | - - - - - - | RS-3 M1-1 B1-3 B3-2 RS-2 RS-2 RS-2 B3-2 RS-3 RS-2 B3-1 B3-1 RS-3 B1-1 | 9 WEST PULLMAN 9 WEST PULLMAN 9 ROSELAND 9 ROSELAND 9 ROSELAND 9 WEST PULLMAN 9 RIVERDALE 9 WEST PULLMAN 9 ROSELAND 9 RIVERDALE 9 RIVERDALE 9 RIVERDALE 9 RIVERDALE 9 RIVERDALE 9 RIVERDALE | Unverified Partially Verified Partially Verified Unverified Unverified Unverified Unverified Partially Verified Partially Verified Unverified Unverified Unverified Unverified Unverified Unverified | | |
| 25-22-317-014-0000 25-22-107-032-0000 25-15-310-040-0000 25-15-302-024-0000 25-28-203-008-0000 25-34-404-015-0000 25-34-319-008-0000 25-34-312-066-0000 25-34-312-015-0000 25-34-312-015-0000 25-34-312-05-0000 25-34-305-0000 | 354 E 118TH ST 11227 S MICHIGAN AVE 10809 S MICHIGAN AVE 10720 S EDBROOKE AVE 207 W 119TH ST 13420 S CORLISS AVE 11821 S MICHIGAN AVE 21 E 100TH ST 13330 S DR MARTIN LUTHER KING JR DR 13765 S LEYDEN AVE 13635 S INDIANA AVE 1320 S VERNON AVE 21S W 119TH ST 337 E 134TH PL | Owned by City | - - | RS-3 M1-1 B1-3 B3-2 RS-3 RS-2 RS-2 RS-3 RS-2 B3-1 B3-1 RS-3 B1-1 RS-3 | 9 WEST PULLMAN 9 WEST PULLMAN 9 ROSELAND 9 ROSELAND 9 ROSELAND 9 ROSELAND 9 RUSET PULLMAN 9 RIVERDALE 9 WEST PULLMAN 9 RIVERDALE 9 WEST PULLMAN 9 RIVERDALE | Unverified Partially Verified Partially Verified Unverified Unverified Unverified Unverified Partially Verified Unverified Unverified Unverified Unverified Unverified Unverified Unverified Unverified | | |
| 25-22-317-014-0000 25-22-107-032-0000 25-15-310-040-0000 25-15-302-024-0000 25-15-302-024-0000 25-28-203-008-0000 25-22-319-008-0000 25-34-312-015-0000 25-34-312-066-0000 25-34-312-015-0000 25-34-312-015-0000 25-34-312-015-0000 25-34-312-015-0000 25-34-312-015-0000 25-34-312-015-00000 25-34-312-015-00000 25-34-312-015-000000000000000000000000000000000 | 354 E 118TH ST 11227 S MICHIGAN AVE 10809 S MICHIGAN AVE 10720 S EDBROOKE AVE 207 W 119TH ST 13420 S CORLISS AVE 11821 S MICHIGAN AVE 21 E 100TH ST 13330 S DR MARTIN LUTHER KING JR DR 13765 S LEYDEN AVE 13320 S VERNON AVE 13320 S VERNON AVE 215 W 119TH ST 337 E 134TH PL 12059 S INDIANA AVE | Owned by City | - - - - - - | RS-3 M1-1 B1-3 B3-2 RS-3 RS-2 RS-2 B3-2 RS-3 RS-2 B3-1 B3-1 RS-3 B1-1 RS-3 RS-2 RS-3 | 9 WEST PULLMAN 9 WEST PULLMAN 9 ROSELAND 9 ROSELAND 9 ROSELAND 9 ROSELAND 9 WEST PULLMAN 9 RIVERDALE 9 WEST PULLMAN 9 RIVERDALE 9 WEST PULLMAN 9 RIVERDALE | Unverified Partially Verified Partially Verified Unverified Unverified Unverified Unverified Unverified Unverified Partially Verified Unverified Partially Verified Unverified | | |
| 25-22-317-014-0000 25-22-107-032-0000 25-15-310-040-0000 25-15-302-024-0000 25-28-203-008-0000 25-34-404-015-0000 25-34-319-008-0000 25-34-312-066-0000 25-34-312-015-0000 25-34-312-015-0000 25-34-312-05-0000 25-34-305-0000 | 354 E 118TH ST 11227 S MICHIGAN AVE 10809 S MICHIGAN AVE 10720 S EDBROOKE AVE 207 W 119TH ST 13420 S CORLISS AVE 11821 S MICHIGAN AVE 21 E 100TH ST 13330 S DR MARTIN LUTHER KING JR DR 13765 S LEYDEN AVE 13635 S INDIANA AVE 1320 S VERNON AVE 21S W 119TH ST 337 E 134TH PL | Owned by City | - - - - - - | RS-3 M1-1 B1-3 B3-2 RS-3 RS-2 RS-2 RS-3 RS-2 B3-1 B3-1 RS-3 B1-1 RS-3 | 9 WEST PULLMAN 9 WEST PULLMAN 9 ROSELAND 9 ROSELAND 9 ROSELAND 9 ROSELAND 9 RUSET PULLMAN 9 RIVERDALE 9 WEST PULLMAN 9 RIVERDALE 9 WEST PULLMAN 9 RIVERDALE | Unverified Partially Verified Partially Verified Unverified Unverified Unverified Unverified Partially Verified Unverified Unverified Unverified Unverified Unverified Unverified Unverified Unverified | | |
| 25-22-317-014-0000 25-22-107-032-0000 25-15-310-040-0000 25-15-302-024-0000 25-15-302-024-0000 25-28-203-008-0000 25-22-319-008-0000 25-34-312-015-0000 25-34-312-066-0000 25-34-312-015-0000 25-34-312-015-0000 25-34-312-015-0000 25-34-312-015-0000 25-34-312-015-0000 25-34-312-015-00000 25-34-312-015-00000 25-34-312-015-000000000000000000000000000000000 | 354 E 118TH ST 11227 S MICHIGAN AVE 10809 S MICHIGAN AVE 10720 S EDBROOKE AVE 207 W 119TH ST 13420 S CORLISS AVE 11821 S MICHIGAN AVE 21 E 100TH ST 13330 S DR MARTIN LUTHER KING JR DR 13765 S LEYDEN AVE 13320 S VERNON AVE 13320 S VERNON AVE 215 W 119TH ST 337 E 134TH PL 12059 S INDIANA AVE | Owned by City | - - - - - - | RS-3 M1-1 B1-3 B3-2 RS-3 RS-2 RS-2 B3-2 RS-3 RS-2 B3-1 B3-1 RS-3 B1-1 RS-3 RS-2 RS-3 | 9 WEST PULLMAN 9 WEST PULLMAN 9 ROSELAND 9 ROSELAND 9 ROSELAND 9 ROSELAND 9 WEST PULLMAN 9 RIVERDALE 9 WEST PULLMAN 9 RIVERDALE 9 WEST PULLMAN 9 RIVERDALE | Unverified Partially Verified Partially Verified Unverified Unverified Unverified Unverified Unverified Unverified Partially Verified Unverified Partially Verified Unverified | | |
| 25-22-317-014-0000 25-22-107-032-0000 25-15-310-040-0000 25-15-302-024-0000 25-28-203-008-0000 25-28-203-008-0000 25-34-310-0000 25-34-312-015-0000 25-34-312-015-0000 25-34-312-015-0000 25-34-312-015-0000 25-34-312-015-0000 25-34-312-015-0000 25-34-312-015-0000 25-32-313-015-0000 25-32-313-015-0000 | 354 E 118TH ST 11227 5 MICHIGAN AVE 10809 S MICHIGAN AVE 10720 S EDBROOKE AVE 207 W 119TH ST 13420 S CORUSS AVE 11821 S MICHIGAN AVE 21 E 100TH ST 13330 S DR MARTIN LUTHER KING JR DR 13765 S LEYDEN AVE 13635 S INDIANA AVE 215 W 119TH ST 337 E 134TH PL 12059 S INDIANA AVE 28 E 119TH ST | Owned by City | - - - - - - | RS-3 M1-1 B1-3 B3-2 RS-3 RS-2 RS-2 RS-3 RS-2 B3-1 RS-3 B1-1 RS-3 RS-3 RS-3 RS-3 | 9 WEST PULLMAN 9 WEST PULLMAN 9 ROSELAND 9 ROSELAND 9 ROSELAND 9 WEST PULLMAN 9 RIVERDALE 9 WEST PULLMAN 9 ROSELAND 9 RIVERDALE 9 WEST PULLMAN 9 RIVERDALE | Unverified Partially Verified Partially Verified Unverified Unverified Unverified Unverified Partially Verified Partially Verified Unverified Unverified Unverified Unverified Unverified Unverified Unverified Unverified Unverified Unverified Unverified | | |
| 25-22-317-014-0000 25-22-107-032-0000 25-15-310-040-0000 25-15-302-024-0000 25-28-203-008-0000 25-34-404-015-0000 25-34-312-068-0000 25-34-312-068-0000 25-34-312-015-0000 25-34-312-015-0000 25-34-312-015-0000 25-34-312-015-0000 25-34-312-015-0000 25-32-310-013-0000 25-32-310-013-0000 25-32-310-013-0000 25-32-310-013-00000 25-32-310-013-00000 25-32-310-0000000 25-32-310-00000000000000000000000000000000 | 354 E 118TH ST 11227 S MICHIGAN AVE 1020 S EDBROOKE AVE 10720 S EDBROOKE AVE 207 W 119TH ST 13420 S CORLISS AVE 11821 S MICHIGAN AVE 21 E 100TH ST 13330 S DR MARTIN LUTHER KING JR DR 13765 S LEYDEN AVE 13320 S VERNON AVE 215 W 119TH ST 337 E 134TH PL 12059 S INDIANA AVE 28 E 119TH ST 15 E 113TH PL 1388 E KENSINGTON AVE | Owned by City | - - - - - - | RS-3 M1-1 B1-3 B3-2 RS-3 RS-2 RS-2 RS-3 RS-2 RS-3 RS-2 RS-3 RS-1 RS-3 RS-3 RS-3 RS-3 RS-3 RS-3 RS-3 | 9 WEST PULLMAN 9 WEST PULLMAN 9 ROSELAND 9 ROSELAND 9 ROSELAND 9 ROSELAND 9 RIVERDALE 9 WEST PULLMAN 9 RIVERDALE 9 WEST PULLMAN | Unverified Partially Verified Partially Verified Partially Verified Unverified Unverified Unverified Unverified Unverified Partially Verified Unverified | | |
| 25-22-317-014-0000 25-22-107-032-0000 25-15-310-404-0000 25-15-302-024-0000 25-28-203-008-0000 25-28-203-008-0000 25-34-310-0000 25-34-310-0000 25-34-312-015-0000 25-34-312-015-0000 25-34-312-015-0000 25-34-312-015-0000 25-34-305-008-0000 25-32-210-009-0000 25-22-210-009-0000 25-22-210-005-0000 25-22-306-67-0000 25-22-306-67-0000 | 354 E 118TH ST 11227 5 MICHIGAN AVE 10809 S MICHIGAN AVE 10720 S EDBROOKE AVE 207 W 119TH ST 13420 S CORUSS AVE 11821 S MICHIGAN AVE 21 E 100TH ST 13330 S DR MARTIN LUTHER KING JR DR 13765 S LEYDEN AVE 13635 S INDIANA AVE 215 W 119TH ST 337 E 134TH PL 12059 S INDIANA AVE 28 E 119TH ST 15 E 113TH PL 388 E KENSINGTON AVE 373 E KENSINGTON AVE | Owned by City | - - - - - - | RS-3 M1-1 B1-3 B3-2 RS-3 RS-2 RS-2 B3-2 RS-2 B3-1 B3-1 RS-3 B1-1 RS-3 RS-3 B1-1 RS-3 RS-3 B3-1 B3-1 | 9 WEST PULLMAN 9 WEST PULLMAN 9 ROSELAND 9 ROSELAND 9 ROSELAND 9 ROSELAND 9 WEST PULLMAN 9 RIVERDALE 9 WEST PULLMAN 9 ROSELAND 9 RIVERDALE 9 RIVERDALE 9 RIVERDALE 9 RIVERDALE 9 RIVERDALE 9 RIVERDALE 9 WEST PULLMAN 9 ROSELAND 9 WEST PULLMAN 9 ROSELAND 9 WEST PULLMAN 9 ROSELAND 9 WEST PULLMAN 9 WEST PULLMAN | Unverified Partially Verified Partially Verified Unverified Unverified Unverified Unverified Unverified Unverified Partially Verified Partially Verified Partially Verified Unverified Partially Verified Partially Verified | | |
| 25-22-317-014-0000 25-22-107-032-0000 25-15-310-040-0000 25-15-302-024-0000 25-28-203-008-0000 25-34-404-015-0000 25-34-312-066-0000 25-34-312-066-0000 25-34-312-015-0000 25-34-312-015-0000 25-34-312-015-0000 25-34-312-015-0000 25-32-310-013-0000 25-32-310-013-0000 25-32-310-013-0000 25-32-310-013-0000 25-32-310-013-00000 25-32-310-013-00000 25-32-310-013-00000 25-32-310-013-000000 25-32-310-013-000000 25-32-310-013-0000000000000000000000000000 | 354 E 118TH ST 11227 S MICHIGAN AVE 1020 S EDBROOKE AVE 10720 S EDBROOKE AVE 207 W 119TH ST 13420 S CORLISS AVE 11821 S MICHIGAN AVE 11821 S MICHIGAN AVE 12 E 100TH ST 13330 S DR MARTIN LUTHER KING JR DR 13765 S LEYDEN AVE 13320 S VERNON AVE 13320 S VERNON AVE 215 W 119TH ST 337 E 134TH PL 12059 S INDIANA AVE 28 E 119TH ST 15 E 113TH PL 1888 E KENSINGTON AVE 373 E KENSINGTON AVE 373 E KENSINGTON AVE 10204 S EGGLESTON AVE | Owned by City | - - - - - - | RS-3 M1-1 B1-3 B3-2 RS-2 RS-2 B3-2 RS-2 B3-1 B3-1 RS-2 RS-3 B1-1 RS-2 RS-3 B1-1 RS-3 B3-1 RS-3 RS-3 RS-3 RS-3 | 9 WEST PULLMAN 9 WEST PULLMAN 9 ROSELAND 9 ROSELAND 9 ROSELAND 9 ROSELAND 9 REST PULLMAN 9 RIVERDALE 9 WEST PULLMAN 9 RIVERDALE 9 WEST PULLMAN | Unverified Partially Verified Partially Verified Partially Verified Unverified Unverified Unverified Unverified Unverified Partially Verified Unverified U | | |
| 25-22-317-014-0000 25-22-107-032-0000 25-15-310-040-0000 25-15-302-024-0000 25-15-302-024-0000 25-28-203-008-0000 25-28-203-008-0000 25-34-312-015-0000 25-34-312-015-0000 25-34-312-015-0000 25-34-312-015-0000 25-34-312-015-0000 25-34-312-015-0000 25-22-319-0000 25-22-319-0000 25-22-319-0000 25-22-319-005-0000 25-22-319-05-0000 25-22-310-05-0000 25-22-306-07-0000 25-22-306-07-0000 25-22-306-07-0000 25-29-330-000-0000 25-34-403-050-0000 | 354 E 118TH ST 11227 S MICHIGAN AVE 1020 S EDBROOKE AVE 207 W 119TH ST 13420 S CORLISS AVE 11821 S MICHIGAN AVE 21 E 100TH ST 13330 S DR MARTIN LUTHER KING JR DR 13765 S LEYDEN AVE 215 W 119TH ST 3330 S DR MARTIN LUTHER KING JR DR 13765 S LEYDEN AVE 13320 S VERNON AVE 215 W 119TH ST 337 E 134TH PL 12059 S INDIANA AVE 28 E 119TH ST 15 E 113TH ST 15 E 113TH PL 388 E KENSINGTON AVE 373 E KENSINGTON AVE 373 E KENSINGTON AVE 373 E KENSINGTON AVE 373 E KENSINGTON AVE 732 E 134TH PL | Owned by City | - - - - - - | RS-3 M1-1 B3-2 RS-3 RS-2 RS-2 RS-2 RS-2 B3-1 RS-3 RS-3 RS-2 B3-1 RS-3 RS-2 RS-3 RS-2 RS-3 RS-2 RS-3 RS-2 RS-3 RS-2 RS-3 | 9 WEST PULLMAN 9 WEST PULLMAN 9 ROSELAND 9 ROSELAND 9 ROSELAND 9 ROSELAND 9 RIVERDALE 9 WEST PULLMAN 9 RIVERDALE 9 WEST PULLMAN | Unverified Partially Verified Partially Verified Unverified | | |
| 25-22-317-014-0000 25-22-107-032-0000 25-15-310-040-0000 25-15-302-024-0000 25-28-203-008-0000 25-34-404-015-0000 25-13-308-013-0000 25-34-310-308-013-0000 25-34-312-015-0000 25-34-312-015-0000 25-34-312-015-0000 25-34-305-008-0000 25-32-310-009-0000 25-32-210-009-0000 25-22-306-027-0000 25-22-306-027-0000 25-22-306-027-0000 25-34-408-005-00000 25-34-408-005-00000 | 354 E 118TH ST 11227 5 MICHIGAN AVE 10809 S MICHIGAN AVE 10720 S EDBROOKE AVE 207 W 119TH ST 13420 S CORLISS AVE 11821 S MICHIGAN AVE 21 E 100TH ST 13330 S DR MARTIN LUTHER KING JR DR 13765 S LEYDEN AVE 13635 S INDIANA AVE 215 W 119TH ST 337 E 134TH PL 12059 S INDIANA AVE 28 E 119TH ST 15 E 113TH PL 338 E KENSINGTON AVE 373 E KENSINGTON AVE 373 E KENSINGTON AVE 10204 S EGGLESTON AVE 1024 S EGGLESTON AVE 1024 S EGGLESTON AVE 1024 S EGGLESTON AVE 1024 S EGGLESTON AVE 1025 E 134TH PL | Owned by City | - - - - - - | RS-3 M1-1 B1-3 B3-2 RS-3 RS-2 RS-2 RS-3 RS-2 RS-3 RS-2 RS-3 RS-1 RS-1 RS-3 RS-3 RS-3 RS-3 RS-3 RS-3 RS-3 RS-3 | 9 WEST PULLMAN 9 WEST PULLMAN 9 ROSELAND 9 ROSELAND 9 ROSELAND 9 ROSELAND 9 ROSELAND 9 WEST PULLMAN 9 RIVERDALE 9 WEST PULLMAN 9 RIVERDALE 9 RIVERDALE 9 RIVERDALE 9 RIVERDALE 9 RIVERDALE 9 RIVERDALE 9 WEST PULLMAN 9 RIVERDALE 9 WEST PULLMAN | Unverified Partially Verified Partially Verified Unverified Partially Verified Unverified Unverified Unverified Partially Verified Unverified Partially Verified Unverified | | |
| 25-22-317-014-0000 25-32-107-032-0000 25-15-310-040-0000 25-15-302-024-0000 25-38-404-015-0000 25-28-203-008-0000 25-22-319-008-0000 25-34-312-066-0000 25-34-312-066-0000 25-34-312-066-0000 25-34-312-066-0000 25-34-312-069-0000 25-34-312-069-0000 25-34-312-069-0000 25-34-312-069-0000 25-34-312-099-0000 25-32-309-00000 25-32-309-00000 25-32-309-00000 25-32-309-00000 25-32-309-000000 25-32-309-000000 25-34-408-006-00000 25-34-408-006-00000 | 354 E 118TH ST 11277 S MICHIGAN AVE 1020 S EDBROOKE AVE 10720 S EDBROOKE AVE 10720 S EDBROOKE AVE 207 W 119TH ST 13420 S CORLISS AVE 11821 S MICHIGAN AVE 21 E 100TH ST 13765 S LEYDEN AVE 13330 S DR MARTIN LUTHER KING JR DR 13765 S LEYDEN AVE 13330 S VERNON AVE 215 W 119TH ST 337 E 134TH PL 12059 S INDIANA AVE 28 E 119TH ST 15 E 113TH PL 1388 E KENSINGTON AVE 373 E KENSINGTON AVE 373 E KENSINGTON AVE 373 E SENSINGTON AVE 373 E SEGLESTON AVE 1321 E 134TH PL 1222 E 134TH PL 1233 E 134TH PL 123437 S CORLISS AVE | Owned by City | - - - - - - | RS-3 M1-1 B1-3 B3-2 RS-3 RS-2 RS-2 B3-1 RS-3 RS-3 RS-3 RS-3 RS-3 RS-3 RS-3 RS-3 | 9 WEST PULLMAN 9 WEST PULLMAN 9 ROSELAND 9 ROSELAND 9 ROSELAND 9 ROSELAND 9 WEST PULLMAN 9 RIVERDALE 9 WEST PULLMAN 9 RIVERDALE 9 RIVERDALE 9 RIVERDALE 9 RIVERDALE 9 RIVERDALE 9 WEST PULLMAN 9 WEST PUL | Unverified Partially Verified Partially Verified Unverified | | |
| 25-22-317-014-0000 25-22-107-032-0000 25-15-310-040-0000 25-15-302-024-0000 25-28-203-008-0000 25-34-404-015-0000 25-13-308-013-0000 25-34-310-308-013-0000 25-34-312-015-0000 25-34-312-015-0000 25-34-312-015-0000 25-34-305-008-0000 25-32-310-009-0000 25-32-210-009-0000 25-22-306-027-0000 25-22-306-027-0000 25-22-306-027-0000 25-34-408-005-00000 25-34-408-005-00000 | 354 E 118TH ST 11227 5 MICHIGAN AVE 10809 S MICHIGAN AVE 10720 S EDBROOKE AVE 207 W 119TH ST 13420 S CORLISS AVE 11821 S MICHIGAN AVE 21 E 100TH ST 13330 S DR MARTIN LUTHER KING JR DR 13765 S LEYDEN AVE 13635 S INDIANA AVE 215 W 119TH ST 337 E 134TH PL 12059 S INDIANA AVE 28 E 119TH ST 15 E 113TH PL 338 E KENSINGTON AVE 373 E KENSINGTON AVE 373 E KENSINGTON AVE 10204 S EGGLESTON AVE 1024 S EGGLESTON AVE 1024 S EGGLESTON AVE 1024 S EGGLESTON AVE 1024 S EGGLESTON AVE 1025 E 134TH PL | Owned by City | - - - - - - | RS-3 M1-1 B1-3 B3-2 RS-3 RS-2 RS-2 B3-1 RS-3 RS-2 B3-1 RS-3 B1-1 RS-3 RS-3 RS-2 RS-3 RS-2 RS-3 RS-2 RS-2 RS-2 RS-3 RS-2 RS-3 RS-2 RS-2 RS-3 RS-2 | 9 WEST PULLMAN 9 WEST PULLMAN 9 ROSELAND 9 ROSELAND 9 ROSELAND 9 ROSELAND 9 RIVERDALE 9 WEST PULLMAN 9 RIVERDALE 9 WEST PULLMAN | Unverified Partially Verified Partially Verified Unverified | | |
| 25-22-317-014-0000 25-32-107-032-0000 25-15-310-040-0000 25-15-302-024-0000 25-38-404-015-0000 25-28-203-008-0000 25-22-319-008-0000 25-34-312-066-0000 25-34-312-066-0000 25-34-312-066-0000 25-34-312-066-0000 25-34-312-069-0000 25-34-312-069-0000 25-34-312-069-0000 25-34-312-069-0000 25-34-312-099-0000 25-32-309-00000 25-32-309-00000 25-32-309-00000 25-32-309-00000 25-32-309-000000 25-32-309-000000 25-34-408-006-00000 25-34-408-006-00000 | 354 E 118TH ST 11277 S MICHIGAN AVE 1020 S EDBROOKE AVE 10720 S EDBROOKE AVE 10720 S EDBROOKE AVE 207 W 119TH ST 13420 S CORLISS AVE 11821 S MICHIGAN AVE 21 E 100TH ST 13765 S LEYDEN AVE 13330 S DR MARTIN LUTHER KING JR DR 13765 S LEYDEN AVE 13330 S VERNON AVE 215 W 119TH ST 337 E 134TH PL 12059 S INDIANA AVE 28 E 119TH ST 15 E 113TH PL 1388 E KENSINGTON AVE 373 E KENSINGTON AVE 373 E KENSINGTON AVE 373 E SENSINGTON AVE 373 E SEGLESTON AVE 1321 E 134TH PL 1222 E 134TH PL 1233 E 134TH PL 123437 S CORLISS AVE | Owned by City | - - - - - - | RS-3 M1-1 B1-3 B3-2 RS-3 RS-2 RS-2 B3-1 RS-3 RS-3 RS-3 RS-3 RS-3 RS-3 RS-3 RS-3 | 9 WEST PULLMAN 9 WEST PULLMAN 9 ROSELAND 9 ROSELAND 9 ROSELAND 9 ROSELAND 9 WEST PULLMAN 9 RIVERDALE 9 WEST PULLMAN 9 RIVERDALE 9 RIVERDALE 9 RIVERDALE 9 RIVERDALE 9 RIVERDALE 9 WEST PULLMAN 9 WEST PUL | Unverified Partially Verified Partially Verified Unverified | | |
| 25-22-317-014-0000 25-22-107-032-0000 25-15-310-040-0000 25-15-302-024-0000 25-15-302-024-0000 25-28-203-008-0000 25-34-408-10-0000 25-34-112-066-0000 25-34-312-015-0000 25-34-312-015-0000 25-34-312-015-0000 25-34-312-015-0000 25-34-312-015-0000 25-34-312-015-0000 25-32-315-005-0000 25-32-315-005-0000 25-32-316-005-0000 25-32-316-005-0000 25-32-316-005-0000 25-32-316-005-0000 25-34-408-005-0000 25-34-408-005-0000 25-34-408-005-0000 25-34-408-005-0000 25-34-408-005-0000 25-34-408-005-0000 25-34-408-005-0000 | 354 E 118TH ST 11227 S MICHIGAN AVE 10809 S MICHIGAN AVE 10720 S EDBROOKE AVE 207 W 119TH ST 13420 S CORLISS AVE 11821 S MICHIGAN AVE 11821 S MICHIGAN AVE 21 E 100TH ST 13330 S DR MARTIN LUTHER KING JR DR 13365 S LEYDEN AVE 13320 S VERNON AVE 215 W 119TH ST 337 E 134TH PL 12059 S INDIANA AVE 28 E 119TH ST 15 E 113TH ST 15 E 113TH PL 1888 E KENSINGTON AVE 273 E KENSINGTON AVE 273 E SERSINGTON AVE 1732 E 134TH PL 1734 E 134TH PL 1744 S E 134TH PL 1755 E 134TH PL 1756 E 134TH PL 1757 E 134TH PL 1758 E 134TH ST 1758 E 134TH ST 1758 E 134TH ST 1758 E S CORLISS AVE 13337 S CORLISS AVE | Owned by City | - - - - - - | RS-3 M1-1 B1-3 B3-2 RS-3 RS-2 RS-2 B3-1 RS-3 RS-2 B3-1 RS-3 B1-1 RS-3 RS-3 RS-2 RS-3 RS-2 RS-3 RS-2 RS-2 RS-2 RS-3 RS-2 RS-3 RS-2 RS-2 RS-3 RS-2 | 9 WEST PULLMAN 9 WEST PULLMAN 9 ROSELAND 9 ROSELAND 9 ROSELAND 9 ROSELAND 9 RIVERDALE 9 WEST PULLMAN 9 RIVERDALE 9 WEST PULLMAN | Unverified Partially Verified Partially Verified Unverified | | |
| 25-22-317-014-0000 25-22-107-032-0000 25-15-310-040-0000 25-15-302-024-0000 25-28-203-008-0000 25-34-404-015-0000 25-34-404-015-0000 25-34-312-013-0000 25-34-312-015-0000 25-34-312-015-0000 25-34-312-015-0000 25-34-312-015-0000 25-34-305-008-0000 25-32-310-009-0000 25-22-310-009-0000 25-22-310-009-0000 25-22-310-009-0000 25-22-310-009-0000 25-34-408-009-0000 25-34-408-009-0000 25-34-408-009-0000 25-34-408-009-0000 25-34-408-009-0000 25-34-408-009-0000 25-34-408-009-0000 25-34-408-009-0000 25-34-408-009-0000 25-34-408-009-0000 25-34-408-009-0000 25-34-408-009-0000 25-34-408-009-0000 25-34-408-009-0000 25-34-408-009-0000 25-34-408-009-0000 25-34-408-009-0000 25-34-408-009-0000 25-34-408-009-0000 | 354 E 118TH ST 11227 5 MICHIGAN AVE 10809 S MICHIGAN AVE 10720 S EDBROOKE AVE 207 W 119TH ST 13420 S CORLISS AVE 11821 S MICHIGAN AVE 21 E 100TH ST 13330 S DR MARTIN LUTHER KING JR DR 13765 S LEYDEN AVE 13635 S INDIANA AVE 215 W 119TH ST 337 E 134TH PL 12059 S INDIANA AVE 28 E 119TH ST 15 E 113TH PL 213TH PL | Owned by City | | RS-3 M1-1 B1-3 B3-2 RS-3 RS-2 RS-2 RS-2 RS-3 RS-2 RS-3 RS-1 B3-1 RS-3 RS-3 RS-3 RS-3 RS-3 RS-3 RS-2 RS-3 RS-2 RS-3 RS-2 RS-3 RS-2 RS-3 RS-3 RS-2 RS-3 RS-2 RS-3 RS-3 RS-3 RS-3 RS-3 RS-3 RS-3 RS-3 | 9 WEST PULLMAN 9 WEST PULLMAN 9 ROSELAND 9 ROSELAND 9 ROSELAND 9 ROSELAND 9 ROSELAND 9 RUSET PULLMAN 9 RIVERDALE 9 WEST PULLMAN 9 RIVERDALE 9 RIVERDALE 9 RIVERDALE 9 RIVERDALE 9 RIVERDALE 9 RIVERDALE 9 WEST PULLMAN 9 RIVERDALE 9 WEST PULLMAN 9 ROSELAND 9 WEST PULLMAN 9 RIVERDALE 9 RIVERDALE 9 RIVERDALE | Unverified Partially Verified Partially Verified Unverified Unverified Unverified Unverified Unverified Unverified Partially Verified Unverified | | |
| 25-22-317-014-0000 25-22-107-032-0000 25-15-310-040-0000 25-15-302-024-0000 25-15-302-024-0000 25-38-404-015-0000 25-34-103-0000 25-34-103-0000 25-34-110-0000 25-34-312-015-0000 25-34-312-015-0000 25-34-312-015-0000 25-34-312-015-0000 25-34-312-015-0000 25-34-312-015-0000 25-34-312-015-0000 25-34-312-015-0000 25-34-315-005-0000 25-34-315-005-0000 25-34-315-005-0000 25-34-315-005-0000 25-34-315-005-0000 25-34-315-005-0000 25-34-315-005-0000 25-34-315-005-0000 25-34-315-005-0000 25-34-315-005-0000 25-34-315-005-0000 25-34-315-005-0000 25-34-315-005-0000 25-34-315-005-0000 25-34-315-005-0000 25-34-315-005-0000 25-34-315-005-0000 25-34-315-005-0000 25-34-315-005-0000 25-34-315-005-0000 25-34-315-005-0000 25-34-315-005-0000 | 354 E 118TH ST 11227 S MICHIGAN AVE 10700 S EDBROOKE AVE 207 W 119TH ST 13420 S CORLISS AVE 11821 S MICHIGAN AVE 11821 S MICHIGAN AVE 21 E 100TH ST 13330 S DR MARTIN LUTHER KING JR DR 13765 S LEYDEN AVE 13320 S VERNON AVE 215 W 119TH ST 337 E 134TH PL 12059 S INDIANA AVE 28 E 119TH ST 15 E 113TH PL 388 E KENSINGTON AVE 273 E KENSINGTON AVE 273 E 134TH PL 232 E 134TH PL 233 E 134TH PL 234 E 134TH ST 13437 S CORLISS AVE 13326 S OR MARTIN LUTHER KING JR DR 35 E ILSTH ST 155 E 113TH ST 154 E 113TH ST 154 E 135TH ST 155 E 113TH ST 156 E 135TH ST 157 E 135TH ST | Owned by City | | RS-3 M1-1 B1-3 B3-2 RS-3 RS-2 RS-2 RS-3 RS-2 B3-1 RS-3 B1-1 RS-3 RS-2 RS-3 RS-2 RS-3 RS-2 RS-2 RS-2 RS-2 RS-3 RS-2 RS-3 RS-2 RS-3 RS-2 RS-3 RS-2 RS-3 RS-2 RS-3 RS-3 RS-2 RS-3 RS-3 RS-3 RS-3 RS-2 RS-3 RS-3 RS-3 RS-3 RS-3 RS-3 RS-3 RS-3 | 9 WEST PULLMAN 9 WEST PULLMAN 9 ROSELAND 9 ROSELAND 9 ROSELAND 9 ROSELAND 9 ROSELAND 9 RIVERDALE 9 WEST PULLMAN 9 RIVERDALE 9 WEST PULLMAN 9 RIVERDALE | Unverified Partially Verified Partially Verified Unverified | | |
| 25-22-317-014-0000 25-22-107-032-0000 25-15-310-404-0000 25-15-302-024-0000 25-28-203-008-0000 25-34-404-015-0000 25-34-404-015-0000 25-34-312-013-0000 25-34-312-015-0000 25-34-312-015-0000 25-34-312-015-0000 25-34-312-015-0000 25-34-305-0000 25-34-305-00000 25-34-305-00000 25-22-310-00000 25-22-310-00000 25-22-310-00000 25-22-310-0000000 25-22-310-00000000000000000000000000000000 | 354 E 118TH ST 11227 5 MICHIGAN AVE 10809 S MICHIGAN AVE 10720 S EDBROOKE AVE 207 W 119TH ST 13420 S CORLISS AVE 11821 S MICHIGAN AVE 21 E 100TH ST 13330 S DR MARTIN LUTHER KING JR DR 13765 S LEYDEN AVE 13635 S INDIANA AVE 215 W 119TH ST 337 E 134TH PL 12059 S INDIANA AVE 28 E 119TH ST 15 E 113TH PL 12059 S INDIANA AVE 28 E KENSINGTON AVE 273 E KENSINGTON AVE 273 E KENSINGTON AVE 373 E KENSINGTON AVE 373 E KENSINGTON AVE 373 E 134TH PL 222 E 134TH PL 223 E 134TH ST 13437 S CORLISS AVE 13326 S DR MARTIN LUTHER KING JR DR 35 E 118TH ST 11752 S INDIANA AVE 544 E 134TH PL 1337 S PRAIRIE AVE | Owned by City | | RS-3 M1-1 B1-3 B3-2 RS-3 RS-2 RS-2 RS-3 RS-2 RS-3 RS-2 RS-3 RS-2 RS-3 RS-3 RS-3 RS-3 RS-2 RS-3 RS-2 RS-3 RS-2 RS-3 RS-2 RS-3 RS-2 RS-3 RS-2 RS-3 RS-2 RS-3 RS-3 RS-2 RS-3 RS-3 RS-3 RS-2 RS-3 RS-3 RS-3 RS-3 RS-3 RS-3 RS-3 RS-3 | 9 WEST PULLMAN 9 WEST PULLMAN 9 ROSELAND 9 ROSELAND 9 ROSELAND 9 ROSELAND 9 ROSELAND 9 RUSET PULLMAN 9 RIVERDALE 9 WEST PULLMAN 9 RIVERDALE 9 WEST PULLMAN 9 RIVERDALE 9 WEST PULLMAN 9 ROSELAND 9 WEST PULLMAN 9 RIVERDALE | Unverified Partially Verified Partially Verified Unverified Unverified Unverified Unverified Unverified Partially Verified Unverified | | |
| 25-22-317-014-0000 25-22-107-032-0000 25-15-310-040-0000 25-15-302-024-0000 25-15-302-024-0000 25-28-203-008-0000 25-28-203-008-0000 25-34-310-0000 25-34-312-066-0000 25-34-312-066-0000 25-34-312-066-0000 25-34-312-066-0000 25-34-310-0000 25-34-310-0000 25-34-310-0000 25-22-3008-0000 25-22-3008-0000 25-22-3008-0000 25-22-308-008-0000 25-22-308-008-0000 25-22-308-008-0000 25-34-408-008-0000 25-34-408-008-0000 25-34-408-008-0000 25-34-408-008-0000 25-34-408-008-0000 25-34-408-008-0000 25-34-408-008-0000 25-34-408-008-0000 25-34-408-008-0000 25-34-408-008-0000 25-34-314-028-0000 25-34-314-028-0000 25-34-410-00000 25-34-410-00000 25-34-410-00000 25-34-410-00000 25-34-410-000000 25-34-410-00000000000000000000000000000000 | 354 E 118TH ST 11227 S MICHIGAN AVE 10202 S EDBROOKE AVE 10720 S EDBROOKE AVE 207 W 119TH ST 11821 S MICHIGAN AVE 11821 S MICHIGAN AVE 21 E 100TH ST 13330 S DR MARTIN LUTHER KING JR DR 13765 S LEYDEN AVE 13320 S VERNON AVE 215 W 119TH ST 3330 S VERNON AVE 215 W 119TH ST 337 E 134TH PL 12059 S INDIANA AVE 28 E 119TH ST 15 E 113TH PL 388 E KENSINGTON AVE 373 E KENSINGTON AVE 732 E 134TH ST 13437 S CORLISS AVE 13347 S CORLISS AVE 13347 S CORLISS AVE 13347 S CORLISS AVE 13347 S TORLIST AVE 544 E 134TH PL 13337 S IDDIANA AVE 544 E 134TH PL 13337 S DRAIRIE AVE 544 E 134TH PL 13337 S PRAIRIE AVE 544 E 134TH PL | Owned by City | | RS-3 M1-1 B1-3 B3-2 RS-3 RS-2 RS-2 B3-1 RS-3 RS-3 RS-3 RS-3 RS-3 RS-3 RS-3 RS-2 RS-3 RS-2 RS-3 RS-2 RS-3 RS-2 RS-3 RS-2 RS-3 RS-2 RS-3 RS-2 RS-3 RS-2 RS-3 RS-2 RS-3 RS-2 RS-3 RS-2 RS-3 RS-2 RS-3 RS-2 RS-3 RS-2 RS-3 RS-3 RS-2 RS-3 RS-3 RS-2 RS-3 RS-3 RS-2 RS-3 RS-3 RS-3 RS-2 RS-3 RS-3 RS-3 RS-3 RS-3 RS-3 RS-3 RS-3 | 9 WEST PULLMAN 9 WEST PULLMAN 9 ROSELAND 9 ROSELAND 9 ROSELAND 9 ROSELAND 9 WEST PULLMAN 9 RIVERDALE 9 WEST PULLMAN 9 RIVERDALE 9 RIVERDALE 9 RIVERDALE 9 RIVERDALE 9 RIVERDALE 9 WEST PULLMAN 9 RIVERDALE | Unverified Partially Verified Partially Verified Unverified | | |
| 25-22-317-014-0000 25-22-107-032-0000 25-15-310-040-0000 25-15-302-024-0000 25-15-302-024-0000 25-38-404-015-0000 25-34-103-0000 25-34-103-0000 25-34-112-015-0000 25-34-312-015-0000 25-34-312-015-0000 25-34-312-015-0000 25-34-312-015-0000 25-34-312-015-0000 25-34-312-015-0000 25-32-305-0000 25-32-310-0000 25-32-30-0000 25-32-30-05-0000 25-32-30-05-0000 25-32-30-05-0000 25-32-30-05-0000 25-32-30-05-0000 25-32-310-05-0000 25-34-408-010-0000 25-34-408-010-0000 25-34-4103-015-0000 25-34-4103-015-0000 25-34-4103-015-0000 25-34-4103-015-0000 25-34-4102-0000 25-34-4102-0000 25-34-4102-0000 25-34-4102-0000 25-34-4102-0000 25-34-4102-00000 25-34-4102-00000 25-34-4102-00000 25-34-4102-00000 25-34-4102-00000 25-34-4102-000000 25-34-4102-000000 25-34-4102-0000000 25-34-406-0115-00000 25-34-4102-00000000 | 354 E 118TH ST 11227 S MICHIGAN AVE 10700 S EDBROOKE AVE 207 W 119TH ST 13420 S CORLISS AVE 11821 S MICHIGAN AVE 11821 S MICHIGAN AVE 11821 S MICHIGAN AVE 21 E LIOTH ST 13330 S DR MARTIN LUTHER KING JR DR 13765 S LEYDEN AVE 13330 S VERNON AVE 215 W 119TH ST 3330 S VERNON AVE 215 W 119TH ST 337 E 134TH PL 12059 S INDIANA AVE 28 E 119TH ST 15 E 113TH PL 388 E KENSINGTON AVE 273 E KENSINGTON AVE 373 E KENSINGTON AVE 1324 S EGGLESTON AVE 1324 S OR MARTIN LUTHER KING JR DR 35 E 113TH ST 13437 S CORLISS AVE 13437 S CORLISS AVE 13437 S CORLISS AVE 1352 E 134TH PL 13537 S PRAIRIE AVE 13430 S MARYLAND AVE 209 W 119TH ST | Owned by City | | RS-3 M1-1 B1-3 B3-2 RS-3 RS-2 RS-2 RS-2 B3-1 RS-3 B3-1 RS-3 B3-1 RS-3 RS-2 RS-3 RS-2 RS-2 RS-2 RS-2 RS-2 RS-2 RS-2 RS-2 | 9 WEST PULLMAN 9 WEST PULLMAN 9 ROSELAND 9 ROSELAND 9 ROSELAND 9 ROSELAND 9 ROSELAND 9 RIVERDALE 9 WEST PULLMAN 9 RIVERDALE 9 WEST PULLMAN 9 RIVERDALE | Unverified Partially Verified Partially Verified Unverified | | |
| 25-22-317-014-0000 25-22-107-032-0000 25-15-310-040-0000 25-15-302-024-0000 25-28-203-008-0000 25-34-404-015-0000 25-34-408-013-0000 25-34-312-015-0000 25-34-312-015-0000 25-34-312-015-0000 25-34-312-015-0000 25-34-312-015-0000 25-34-305-008-0000 25-34-305-008-0000 25-32-210-009-0000 25-22-300-0000 25-22-300-0000 25-22-300-0000 25-22-310-00000 25-22-310-00000 25-22-310-0000000 25-22-310-00000000000000000000000000000000 | 354 E 118TH ST 11227 5 MICHIGAN AVE 10809 S MICHIGAN AVE 10720 S EDBROOKE AVE 207 W 119TH ST 13420 S CORLISS AVE 11821 S MICHIGAN AVE 21 E 100TH ST 13330 S DR MARTIN LUTHER KING JR DR 13765 S LEYDEN AVE 13635 S INDIANA AVE 215 W 119TH ST 337 E 134TH PL 12059 S INDIANA AVE 28 E 119TH ST 15 E 113TH PL 2059 S INDIANA AVE 373 E KENSINGTON AVE 373 E KENSINGTON AVE 373 E KENSINGTON AVE 373 E KENSINGTON AVE 373 E S ENSINGTON AVE 374 E 134TH PL 375 E 134TH ST 13437 S CORLISS AVE 336 S EN MARTIN LUTHER KING JR DR 35 E 118TH ST 11752 S INDIANA AVE 544 E 134TH PL 13337 S PRAIRIE AVE 13403 S MARYLAND AVE | Owned by City | | RS-3 M1-1 B1-3 RS-2 RS-2 RS-2 RS-2 RS-2 RS-3 RS-2 RS-3 RS-1 RS-3 RS-2 RS-3 RS-3 RS-2 RS-3 RS-2 RS-3 RS-2 RS-3 RS-2 RS-3 RS-2 RS-3 RS-2 RS-3 RS-2 RS-3 RS-2 RS-3 RS-2 RS-3 RS-2 RS-3 RS-2 RS-3 RS-2 RS-3 RS-2 RS-3 RS-2 RS-3 RS-2 RS-3 RS-2 RS-3 RS-3 RS-2 RS-3 RS-3 RS-3 RS-2 RS-3 RS-3 RS-3 RS-3 RS-3 RS-3 RS-3 RS-3 | 9 WEST PULLMAN 9 WEST PULLMAN 9 ROSELAND 9 ROSELAND 9 ROSELAND 9 ROSELAND 9 ROSELAND 9 ROSELAND 9 REST PULLMAN 9 RIVERDALE 9 WEST PULLMAN 9 RIVERDALE 9 WEST PULLMAN 9 RIVERDALE | Unverified Partially Verified Partially Verified Unverified Unverified Unverified Unverified Partially Verified Unverified Partially Verified Unverified | | |
| 25-22-317-014-0000 25-22-107-032-0000 25-15-310-040-0000 25-15-302-024-0000 25-15-302-024-0000 25-28-203-008-0000 25-28-203-008-0000 25-34-312-015-0000 25-34-312-015-0000 25-34-312-015-0000 25-34-312-015-0000 25-34-312-015-0000 25-34-312-015-0000 25-34-312-015-0000 25-34-312-015-0000 25-34-312-015-0000 25-34-312-015-0000 25-32-30-019-0000 25-22-300-0000 25-34-408-005-0000 25-34-408-005-0000 25-34-408-005-0000 25-34-408-005-0000 25-34-408-005-0000 25-34-408-005-0000 25-34-408-005-0000 25-34-408-005-0000 25-34-314-015-0000 25-34-406-015-0000 25-34-406-015-0000 25-34-406-015-0000 25-34-406-015-0000 25-34-406-015-0000 25-34-406-015-0000 25-34-406-015-0000 25-34-406-015-0000 25-34-406-015-0000 25-34-406-015-0000 25-34-406-015-0000 25-34-406-015-0000 25-34-406-015-0000 25-34-406-015-0000 25-34-406-015-0000 25-34-406-015-0000 | 354 E 118TH ST 11227 S MICHIGAN AVE 10202 S EDBROOKE AVE 207 W 119TH ST 13420 S CORLISS AVE 11821 S MICHIGAN AVE 118215 MICHIGAN AVE 21 E 100TH ST 13330 S DR MARTIN LUTHER KING JR DR 13765 S LEYDEN AVE 13330 S DR MARTIN LUTHER KING JR DR 13765 S LEYDEN AVE 13320 S VERNON AVE 215 W 119TH ST 337 E 134TH PL 12059 S INDIANA AVE 28 E 119TH ST 15 E 113TH PL 388 E KENSINGTON AVE 373 E KENSINGTON AVE 732 E 134TH ST 13437 S CORLISS AVE 13347 S CORLISS AVE 13347 S CORLISS AVE 13347 S TORLISS AVE 13347 S TORLISS AVE 13347 S TORLISS AVE 13337 S PARAIRL LUTHER KING JR DR 354 E 118TH ST 11752 S INDIANA AVE 544 E 134TH PL 13337 S PRAIRIE AVE 13408 S MARYLAND AVE 209 W 119TH ST 13430 S MARYLAND AVE 219 W 119TH ST | Owned by City | | RS-3 M1-1 B1-3 B3-2 RS-3 RS-2 RS-2 B3-1 RS-3 RS-3 RS-3 RS-3 RS-3 RS-3 RS-2 RS-3 RS-2 RS-2 RS-2 RS-2 RS-2 RS-2 RS-2 RS-2 | 9 WEST PULLMAN 9 WEST PULLMAN 9 ROSELAND 9 ROSELAND 9 ROSELAND 9 ROSELAND 9 WEST PULLMAN 9 RIVERDALE 9 WEST PULLMAN 9 RIVERDALE 9 RIVERDALE 9 RIVERDALE 9 RIVERDALE 9 RIVERDALE 9 RIVERDALE 9 WEST PULLMAN 9 RIVERDALE | Unverified Partially Verified Partially Verified Unverified | | |
| 25-22-317-014-0000 25-22-107-032-0000 25-15-310-040-0000 25-15-302-024-0000 25-15-302-024-0000 25-38-404-015-0000 25-34-408-0000 25-34-103-0000 25-34-312-015-0000 25-34-312-015-0000 25-34-312-015-0000 25-34-312-015-0000 25-34-312-015-0000 25-34-312-015-0000 25-34-312-005-0000 25-32-310-0000 25-32-30-05-0000 25-32-30-05-0000 25-32-30-05-0000 25-32-30-05-0000 25-32-30-05-0000 25-32-30-05-0000 25-32-310-05-0000 25-34-408-005-0000 25-34-408-005-0000 25-34-408-005-0000 25-34-408-005-0000 25-34-408-005-0000 25-34-408-005-0000 25-34-408-005-0000 25-34-408-005-0000 25-34-408-005-0000 25-34-408-005-0000 25-34-408-005-0000 25-34-408-005-0000 25-34-408-005-0000 25-34-408-005-0000 25-34-408-005-0000 25-34-408-005-0000 25-34-30-00000 25-38-30-00000 25-38-30-00000 25-38-30-000000 25-38-408-005-0000 | 354 E 118TH ST 11227 S MICHIGAN AVE 10809 S MICHIGAN AVE 10720 S EDBROOKE AVE 207 W 119TH ST 13420 S CORLISS AVE 11821 S MICHIGAN AVE 11821 S MICHIGAN AVE 21 E 100TH ST 13330 S DR MARTIN LUTHER KING JR DR 13765 S LEYDEN AVE 13330 S VERNON AVE 215 W 119TH ST 3320 S VERNON AVE 215 W 119TH ST 337 E 134TH PL 12059 S INDIANA AVE 28 E 119TH ST 15 E 113TH PL 388 E KENSINGTON AVE 273 E KENSINGTON AVE 373 E KENSINGTON AVE 373 E KENSINGTON AVE 1324 S G G G G G G G G G G G G G G G G G G | Owned by City | | RS-3 M1-1 B1-3 B3-2 RS-3 RS-2 RS-2 RS-3 RS-2 RS-3 RS-1 RS-3 RS-3 RS-3 RS-3 RS-3 RS-3 RS-3 RS-2 RS-3 RS-2 RS-3 RS-2 RS-3 RS-2 RS-3 RS-2 RS-3 RS-2 RS-3 RS-1 RS-3 RS-2 RS-3 RS-1 RS-3 RS-2 RS-3 RS-2 RS-3 RS-3 RS-3 RS-3 RS-3 RS-3 RS-3 RS-3 | 9 WEST PULLMAN 9 WEST PULLMAN 9 ROSELAND 9 ROSELAND 9 ROSELAND 9 ROSELAND 9 ROSELAND 9 ROSELAND 9 WEST PULLMAN 9 RIVERDALE 9 WEST PULLMAN 9 RIVERDALE 9 RIVERDALE 9 RIVERDALE 9 RIVERDALE 9 RIVERDALE 9 RIVERDALE 9 WEST PULLMAN 9 ROSELAND 9 WEST PULLMAN 9 RIVERDALE 9 WEST PULLMAN 9 RIVERDALE | Unverified Partially Verified Partially Verified Unverified Partially Verified Unverified Unverified Partially Verified Unverified Partially Verified Unverified | | |
| 25-22-317-014-0000 25-22-107-032-0000 25-15-310-040-0000 25-15-302-024-0000 25-15-302-024-0000 25-28-203-008-0000 25-22-319-008-0000 25-34-4103-01000 25-34-4103-01000 25-34-312-066-0000 25-34-312-066-0000 25-34-312-066-0000 25-34-312-066-0000 25-34-312-066-0000 25-32-2105-0000 25-32-2105-0000 25-32-2105-0000 25-32-305-008-0000 25-22-306-027-0000 25-32-306-027-0000 25-32-306-027-0000 25-34-408-0000 25-34-408-0000 25-34-408-0000 25-34-408-00000 25-34-408-0000 25-34-408-0000 25-34-408-0000 25-34-408-0000 25-34-408-0000 25-34-408-0000 25-34-408-0000 25-34-408-0000 25-34-408-0000 25-34-408-0000 25-34-408-0000 25-34-408-0000 25-34-408-015-0000 25-34-408-015-0000 25-34-408-015-0000 25-34-408-015-0000 25-34-408-015-0000 25-34-408-015-0000 25-34-408-015-0000 25-34-408-015-0000 25-34-408-015-0000 25-34-408-015-0000 25-34-408-015-0000 25-34-408-015-0000 | 354 E 118TH ST 11227 S MICHIGAN AVE 10202 S EDBROOKE AVE 207 W 119TH ST 13420 S CORLISS AVE 11821 S MICHIGAN AVE 13330 S DR MARTIN LUTHER KING JR DR 13765 S LEVDEN AVE 13365 S INDIANA AVE 13320 S VERNON AVE 215 W 119TH ST 337 E 134TH PL 12059 S INDIANA AVE 28 E 119TH ST 15 E 113TH PL 1388 E KENSINGTON AVE 1373 E KENSINGTON AVE 1322 E 134TH PL 12353 S OR MARTIN LUTHER KING JR DR 1324 E 134TH PL 13347 S CORLISS AVE 13345 S DR MARTIN LUTHER KING JR DR 135E 118TH ST 11752 S INDIANA AVE 544 E 134TH PL 13337 S PRAIRIE AVE 13430 S MARYLAND AVE 13430 S MARYLAND AVE 13430 S MARYLAND AVE 13429 S EVANS AVE 13429 S EVANS AVE 13423 S VANS AVE 13431 S MARYLAND AVE | Owned by City | | RS-3 M1-1 B1-3 RS-2 RS-2 RS-2 RS-2 RS-2 B3-1 RS-3 RS-2 RS-3 RS-2 RS-3 RS-3 RS-2 RS-3 RS-2 RS-3 RS-2 RS-3 RS-2 RS-3 RS-2 RS-3 RS-2 RS-3 RS-2 RS-3 RS-2 RS-3 RS-2 RS-3 RS-2 RS-3 RS-2 RS-3 RS-2 RS-3 RS-2 RS-3 RS-2 RS-3 RS-2 RS-3 RS-2 RS-3 RS-3 RS-2 RS-3 RS-2 RS-3 RS-3 RS-3 RS-2 RS-3 RS-3 RS-3 RS-3 RS-3 RS-3 RS-3 RS-3 | 9 WEST PULLMAN 9 WEST PULLMAN 9 ROSELAND 9 ROSELAND 9 ROSELAND 9 ROSELAND 9 ROSELAND 9 ROSELAND 9 REST PULLMAN 9 RIVERDALE 9 WEST PULLMAN 9 RIVERDALE 9 RIVERDALE 9 RIVERDALE 9 RIVERDALE 9 RIVERDALE 9 RIVERDALE 9 WEST PULLMAN 9 ROSELAND 9 WEST PULLMAN 9 RIVERDALE | Unverified Partially Verified Partially Verified Unverified | | |
| 25-22-317-014-0000 25-22-107-032-0000 25-15-310-040-0000 25-15-302-024-0000 25-15-302-024-0000 25-38-404-015-0000 25-34-408-0000 25-34-103-0000 25-34-312-015-0000 25-34-312-015-0000 25-34-312-015-0000 25-34-312-015-0000 25-34-312-015-0000 25-34-312-015-0000 25-34-312-005-0000 25-32-310-0000 25-32-30-05-0000 25-32-30-05-0000 25-32-30-05-0000 25-32-30-05-0000 25-32-30-05-0000 25-32-30-05-0000 25-32-310-05-0000 25-34-408-005-0000 25-34-408-005-0000 25-34-408-005-0000 25-34-408-005-0000 25-34-408-005-0000 25-34-408-005-0000 25-34-408-005-0000 25-34-408-005-0000 25-34-408-005-0000 25-34-408-005-0000 25-34-408-005-0000 25-34-408-005-0000 25-34-408-005-0000 25-34-408-005-0000 25-34-408-005-0000 25-34-408-005-0000 25-34-30-00000 25-38-30-00000 25-38-30-00000 25-38-30-000000 25-38-408-005-0000 | 354 E 118TH ST 11227 S MICHIGAN AVE 10809 S MICHIGAN AVE 10720 S EDBROOKE AVE 207 W 119TH ST 13420 S CORLISS AVE 11821 S MICHIGAN AVE 21 E 100TH ST 13330 S DR MARTIN LUTHER KING JR DR 13765 S LEYDEN AVE 13330 S DR MARTIN LUTHER KING JR DR 13765 S LEYDEN AVE 13320 S VERNON AVE 215 W 119TH ST 337 E 134TH PL 12059 S INDIANA AVE 28 E 119TH ST 15 E 113TH PL 388 E KENSINGTON AVE 373 E KENSINGTON AVE 732 E 134TH ST 13437 S CORLISS AVE 13347 S CORLISS AVE 13347 S CORLISS AVE 13347 S TORLISS AVE 13337 S PRAIRIE AVE 14347 S CORLISS AVE 13337 S PRAIRIE AVE 14347 S CORLISS AVE 13337 S PRAIRIE AVE 13440 S S MARYLAND AVE 209 W 119TH ST 13439 S CORS S MARYLAND AVE 219 W 119TH ST 13439 S EVANS AVE 13431 S MARYLAND AVE 604 E 134TH PL | Owned by City | | RS-3 M1-1 B1-3 B3-2 RS-2 RS-2 RS-2 B3-1 RS-3 RS-3 RS-3 RS-3 RS-3 RS-3 RS-2 RS-3 RS-2 RS-2 RS-2 RS-2 RS-2 RS-2 RS-2 RS-2 | 9 WEST PULLMAN 9 WEST PULLMAN 9 ROSELAND 9 ROSELAND 9 ROSELAND 9 ROSELAND 9 WEST PULLMAN 9 RIVERDALE 9 WEST PULLMAN 9 RIVERDALE 9 RIVERDALE 9 RIVERDALE 9 RIVERDALE 9 RIVERDALE 9 RIVERDALE 9 WEST PULLMAN 9 RIVERDALE | Unverified Partially Verified Partially Verified Unverified | | |
| 25-22-317-014-0000 25-22-107-032-0000 25-15-310-040-0000 25-15-302-024-0000 25-15-302-024-0000 25-28-203-008-0000 25-22-319-008-0000 25-34-4103-01000 25-34-4103-01000 25-34-312-066-0000 25-34-312-066-0000 25-34-312-066-0000 25-34-312-066-0000 25-34-312-066-0000 25-32-2105-0000 25-32-2105-0000 25-32-2105-0000 25-32-305-008-0000 25-22-306-027-0000 25-32-306-027-0000 25-32-306-027-0000 25-34-408-0000 25-34-408-0000 25-34-408-0000 25-34-408-00000 25-34-408-0000 25-34-408-0000 25-34-408-0000 25-34-408-0000 25-34-408-0000 25-34-408-0000 25-34-408-0000 25-34-408-0000 25-34-408-0000 25-34-408-0000 25-34-408-0000 25-34-408-0000 25-34-408-015-0000 25-34-408-015-0000 25-34-408-015-0000 25-34-408-015-0000 25-34-408-015-0000 25-34-408-015-0000 25-34-408-015-0000 25-34-408-015-0000 25-34-408-015-0000 25-34-408-015-0000 25-34-408-015-0000 25-34-408-015-0000 | 354 E 118TH ST 11227 S MICHIGAN AVE 10202 S EDBROOKE AVE 207 W 119TH ST 13420 S CORLISS AVE 11821 S MICHIGAN AVE 13330 S DR MARTIN LUTHER KING JR DR 13765 S LEVDEN AVE 13365 S INDIANA AVE 13320 S VERNON AVE 215 W 119TH ST 337 E 134TH PL 12059 S INDIANA AVE 28 E 119TH ST 15 E 113TH PL 1388 E KENSINGTON AVE 1373 E KENSINGTON AVE 1322 E 134TH PL 12353 S OR MARTIN LUTHER KING JR DR 1324 E 134TH PL 13347 S CORLISS AVE 13345 S DR MARTIN LUTHER KING JR DR 135E 118TH ST 11752 S INDIANA AVE 544 E 134TH PL 13337 S PRAIRIE AVE 13430 S MARYLAND AVE 13430 S MARYLAND AVE 13430 S MARYLAND AVE 13429 S EVANS AVE 13429 S EVANS AVE 13423 S VANS AVE 13431 S MARYLAND AVE | Owned by City | | RS-3 M1-1 B1-3 RS-2 RS-2 RS-2 RS-2 RS-2 B3-1 RS-3 RS-2 RS-3 RS-2 RS-3 RS-3 RS-2 RS-3 RS-2 RS-3 RS-2 RS-3 RS-2 RS-3 RS-2 RS-3 RS-2 RS-3 RS-2 RS-3 RS-2 RS-3 RS-2 RS-3 RS-2 RS-3 RS-2 RS-3 RS-2 RS-3 RS-2 RS-3 RS-2 RS-3 RS-2 RS-3 RS-2 RS-3 RS-3 RS-2 RS-3 RS-2 RS-3 RS-3 RS-3 RS-2 RS-3 RS-3 RS-3 RS-3 RS-3 RS-3 RS-3 RS-3 | 9 WEST PULLMAN 9 WEST PULLMAN 9 ROSELAND 9 ROSELAND 9 ROSELAND 9 ROSELAND 9 ROSELAND 9 ROSELAND 9 REST PULLMAN 9 RIVERDALE 9 WEST PULLMAN 9 RIVERDALE 9 RIVERDALE 9 RIVERDALE 9 RIVERDALE 9 RIVERDALE 9 RIVERDALE 9 WEST PULLMAN 9 ROSELAND 9 WEST PULLMAN 9 RIVERDALE | Unverified Partially Verified Partially Verified Unverified | | |
| 25-22-317-014-0000 25-22-107-032-0000 25-15-310-040-0000 25-15-302-024-0000 25-15-302-024-0000 25-28-203-008-0000 25-28-203-008-0000 25-34-312-015-0000 25-34-312-015-0000 25-34-312-015-0000 25-34-312-015-0000 25-34-312-015-0000 25-34-312-015-0000 25-34-312-015-0000 25-34-312-015-0000 25-34-312-015-0000 25-34-312-015-0000 25-34-312-015-0000 25-34-312-015-0000 25-34-408-005-0000 25-34-408-005-0000 25-34-408-005-0000 25-34-408-005-0000 25-34-408-005-0000 25-34-406-015-0000 25-34-406-015-0000 25-34-406-015-0000 25-34-406-015-0000 25-34-406-015-0000 25-34-406-015-0000 25-34-406-015-0000 25-34-406-015-0000 25-34-406-015-0000 25-34-406-015-0000 25-34-406-015-0000 25-34-406-015-0000 25-34-406-015-0000 25-34-406-015-0000 25-34-406-015-0000 25-34-406-015-0000 25-34-406-015-0000 25-34-406-015-0000 25-34-406-015-0000 25-34-406-015-0000 25-34-406-015-0000 25-34-408-005-0000 25-34-408-005-0000 25-34-408-005-0000 | 354 E 118TH ST 11227 S MICHIGAN AVE 10809 S MICHIGAN AVE 10720 S EDBROOKE AVE 207 W 119TH ST 13420 S CORLISS AVE 11821 S MICHIGAN AVE 21 E 100TH ST 13330 S DR MARTIN LUTHER KING JR DR 13765 S LEYDEN AVE 13330 S DR MARTIN LUTHER KING JR DR 13765 S LEYDEN AVE 13320 S VERNON AVE 215 W 119TH ST 337 E 134TH PL 12059 S INDIANA AVE 28 E 119TH ST 15 E 113TH PL 388 E KENSINGTON AVE 373 E KENSINGTON AVE 732 E 134TH ST 13437 S CORLISS AVE 13347 S CORLISS AVE 13347 S CORLISS AVE 13347 S TORLISS AVE 13337 S PRAIRIE AVE 14347 S CORLISS AVE 13337 S PRAIRIE AVE 14347 S CORLISS AVE 13337 S PRAIRIE AVE 13440 S S MARYLAND AVE 209 W 119TH ST 13439 S CORS S MARYLAND AVE 219 W 119TH ST 13439 S EVANS AVE 13431 S MARYLAND AVE 604 E 134TH PL | Owned by City | | RS-3 M1-1 B1-3 B3-2 RS-2 RS-2 RS-2 B3-1 RS-3 RS-3 RS-3 RS-3 RS-3 RS-3 RS-2 RS-3 RS-2 RS-2 RS-2 RS-2 RS-2 RS-2 RS-2 RS-2 | 9 WEST PULLMAN 9 WEST PULLMAN 9 ROSELAND 9 ROSELAND 9 ROSELAND 9 ROSELAND 9 WEST PULLMAN 9 RIVERDALE 9 WEST PULLMAN 9 RIVERDALE 9 RIVERDALE 9 RIVERDALE 9 RIVERDALE 9 RIVERDALE 9 RIVERDALE 9 WEST PULLMAN 9 RIVERDALE | Unverified Partially Verified Partially Verified Unverified | | |
| 25-22-317-014-0000 25-22-107-032-0000 25-15-310-040-0000 25-15-302-024-0000 25-15-302-024-0000 25-28-203-008-0000 25-34-404-015-0000 25-34-410-0000 25-34-410-0000 25-34-312-015-0000 25-34-312-015-0000 25-34-312-015-0000 25-34-312-015-0000 25-34-312-005-0000 25-34-312-005-0000 25-32-305-0000 25-32-305-0000 25-32-30-05-0000 25-32-30-05-0000 25-32-30-05-0000 25-32-30-05-0000 25-32-310-0000 25-34-408-010-0000 25-34-410-0000 25-34-410-0000 25-34-410-0000 25-34-410-0000 25-34-410-0000 25-34-410-0000 25-34-410-0000 25-34-410-0000 25-34-410-0000 25-34-406-011-0000 25-34-406-011-0000 25-34-406-015-0000 25-34-406-015-0000 25-34-406-015-0000 25-34-406-015-0000 25-34-406-015-0000 25-34-406-015-0000 25-34-406-015-0000 25-34-406-015-0000 25-34-406-015-0000 25-34-406-015-0000 25-34-406-015-0000 25-34-406-015-0000 25-34-406-015-0000 25-34-407-012-0000 25-34-407-012-0000 25-34-407-012-0000 | 354 E 118TH ST 11227 S MICHIGAN AVE 10809 S MICHIGAN AVE 10720 S EDBROOKE AVE 207 W 119TH ST 13420 S CORLISS AVE 11821 S MICHIGAN AVE 11821 S MICHIGAN AVE 21 E 100TH ST 13330 S DR MARTIN LUTHER KING JR DR 13765 S LEYDEN AVE 13635 S INDIANA AVE 135320 S VERNON AVE 215 W 119TH ST 337 E 134TH PL 12059 S INDIANA AVE 28 E 119TH ST 15 E 113TH PL 1388 E KENSINGTON AVE 273 E KENSINGTON AVE 1341T PL 125 E 134TH PL 1337 S CORLISS AVE 13437 S CORLISS AVE 13437 S CORLISS AVE 13437 S PRAIRIE AVE 13408 S MARYLAND AVE 209 W 119TH ST 13408 S MARYLAND AVE 219 W 119TH ST 13429 S EVANS AVE 13415 S MARYLAND AVE | Owned by City Ow | | RS-3 M1-1 B1-3 B3-2 RS-3 RS-2 RS-2 RS-3 RS-2 RS-3 RS-1 B3-1 RS-3 RS-3 RS-3 RS-3 RS-3 RS-2 RS-3 RS-3 RS-2 RS-3 RS-2 RS-3 RS-2 RS-3 RS-2 RS-3 RS-2 RS-3 RS-2 RS-3 RS-2 RS-3 RS-2 RS-3 RS-2 RS-3 RS-2 RS-3 RS-3 RS-2 RS-3 RS-2 RS-3 RS-3 RS-3 RS-3 RS-3 RS-3 RS-3 RS-3 | 9 WEST PULLMAN 9 WEST PULLMAN 9 ROSELAND 9 ROSELAND 9 ROSELAND 9 ROSELAND 9 ROSELAND 9 WEST PULLMAN 9 RIVERDALE 9 WEST PULLMAN 9 RIVERDALE 9 RIVERDALE 9 RIVERDALE 9 RIVERDALE 9 RIVERDALE 9 RIVERDALE 9 WEST PULLMAN 9 ROSELAND 9 WEST PULLMAN 9 RIVERDALE 9 WEST PULLMAN 9 RIVERDALE 9 RIVERDALE 9 WEST PULLMAN 9 RIVERDALE 9 RIVERDALE 9 RIVERDALE 9 RIVERDALE | Unverified Partially Verified Partially Verified Unverified Partially Verified Unverified Unverified Partially Verified Unverified Partially Verified Unverified | | |

| 25-34-302-007-0000 | 427 E 134TH ST | Owned by City | - | M1-1 | 9 RIVERDALE | Unverified | - |
|-------------------------------------------------------------------------------------------------------------------------------------------------------------------------------------------------------------------------------------------------------------------------------------------------------------------------------------------------------------------------------------------------------------------------------------------------------------------------------------------------------------------------------------------------------------------------------------------------------------------------------------------------------------------------------------------------------------------------------------------------------------------------------------------------------------------------------------------------------------------------------------------------------------------------------------------------------------------------------------------------------------------------------------------------------------------------------------------------------------------------------------------------------------------------------------------------------------------------------------------------------------------------------------------------------------------------------------------------------|--------------------------------------------------------------------------------------------------------------------------------------------------------------------------------------------------------------------------------------------------------------------------------------------------------------------------------------------------------------------------------------------------------------------------------------------------------------------------------------------------------------------------------------------------------------------------------------------------------------------------------------------------------------------------------------------------------------------------------------------------------------------------------------------------------------------------------------------------------------------------------------------------------------------------------------------------------------------------------------------------------------------------------------------------------------------------------------------------------------------------------------------------------------------------------------------------------------------------------------------------------------------------------------------------------------------------------------------------------------------------------------------------------------------------------------------------------------------------------------------------------------------------------------------------------------------------------------------------------------------------------------------------------------------------------------------------------------------------------------------------------------------------------------------------------------------------------------------------------------------------------------------------------------------------------------------------------------------------------------------------------------------------------------------------------------------------------------------------------------------------------|--------------------------------------------------------------------------------------------------------------------------------------------------------------------------------------------------------------------------------------------------------------------------------------------------------------------------------------------------------------------------------------------------------------------------------------------------------------------------------------------------------------------------------------------------------------------------------------------------------------------------------------------------------------------------------------------------------------------------------------------------------------------------------------------------------------------------------------------------------------------------------------------------------------------------------------------------------------------------------------------------------------------------------------------------------------------------------------------------------------------------------------------------------------------------------------------------------------------------------------------------------------------------------------------------------------------------------------------------------------------------------------------------------------------------------------------------------------------------------------------------------------------------------------------------------------------------------------------------------------------------------------------------------------------------------------------------------------------------------------------------------------------------------------------------------------------------------------------------------------------------------------------------------------------------------------------------------------------------------------------------------------------------------------------------------------------------------------------------------------------------------|-----------------------|--------------------------------------------------------------------------------------------------------------------------------------------------------------------------------------------------------------------------------------------------------------------------------------------------------------------------------------------------------------------------------------------------------------------------------------------------------------------------------------------------------------------------------------------------------------------------------------------------------------------------------------------------------------------------------------------------------------------------------------------------------------------------------------------------|------------------------------------------------------------------------------------------------------------------------------------------------------------------------------------------------------------------------------------------------------------------------------------------------------------------------------------------------------------------------------------------------------------------------------------------------------------------------------------------------------------------------------------------------------------------------------------------------------------------------------------------------------------------------------------------------------------------------------------------------------------------------------------------------------------------------------------------------------------------------------------------------------------------------------------------------------------------------------------------------------------------------------------------------------------------------------------------------------------------------------------------------------------------------------------------------------------------------------------------------------------------------------------------------------------------------------------------------------------------------------------------------|--------------------------------------------------------------------------------------------------------------------------------------------------------------------------------------------------------------------------------------------------------------------------------------------------------------------------------------------------------------------------------------------------------------------------------------------------------------------------------------------------------------------------------------------------------------------------------------------------------------------------------------------------------------------------------------------------------------------------------------------------------------------------------------------------------------------------------------------------------------------------------------------------------------------------------------------------|--------------------------|
| 25-15-309-020-0000 25-34-408-014-0000 | 10810 S MICHIGAN AVE 955 E 134TH ST | Owned by City Owned by City | - | B3-2 RS-2 | 9 ROSELAND 9 RIVERDALE | Partially Verified Unverified | - |
| 25-15-203-012-0000 | 563 E 103RD ST | Owned by City | - | B3-1 | 9 ROSELAND | Unverified | |
| 25-34-103-031-0000 | 13306 S DR MARTIN LUTHER KING JR DR | Owned by City | _ | RS-2 | 9 RIVERDALE | Partially Verified | - |
| 25-22-119-004-0000 | 11443 S MICHIGAN AVE | Owned by City | - | B3-2 | 9 ROSELAND | Unverified | _ |
| 25-34-300-028-0000 | 243 E 134TH ST | Owned by City | - | RS-2 | 9 RIVERDALE | Unverified | - |
| 25-15-318-010-0000 | 10923 S MICHIGAN AVE | Owned by City | - | B3-2 | 9 ROSELAND | Unverified | |
| 25-22-317-012-0000 | 11731 S CALUMET AVE | Owned by City | - | RS-3 | 9 WEST PULLMAN | Unverified | |
| 25-34-302-017-0000 | 411 E 134TH ST | Owned by City | - | M1-1 | 9 RIVERDALE | Unverified | - |
| 25-34-403-009-0000 | 637 E 134TH ST | Owned by City | - | RS-2 | 9 RIVERDALE | Unverified | - |
| 25-22-321-020-0000 | 143 E 118TH PL | Owned by City | - | RS-3 | 9 WEST PULLMAN | Unverified | - |
| 25-27-112-014-0000 | 12010 S CALUMET AVE | Owned by City | - | RS-3 | 9 WEST PULLMAN | Unverified | - |
| 25-34-407-001-0000 | 13401 S MARYLAND AVE | Owned by City | - | RS-2 | 9 RIVERDALE | Unverified | - |
| 25-34-308-012-0000 | 237 E 135TH PL | Owned by City | - | RS-2 | 9 RIVERDALE | Unverified | - |
| 25-34-403-038-0000 | 648 E 134TH PL | Owned by City | - | RS-2 | 9 RIVERDALE | Unverified | - |
| 25-15-310-012-0000 | 10837 S MICHIGAN AVE | Owned by City | - | B3-2 | 9 ROSELAND | Unverified | - |
| 25-34-403-057-0000 | 608 E 134TH PL | Owned by City | - | RS-2 | 9 RIVERDALE | Unverified | - |
| 25-34-314-024-0000 | 540 E 134TH PL | Owned by City | - | M1-1 | 9 RIVERDALE | Unverified | - |
| 25-34-404-004-0000 | 13413 S EVANS AVE | Owned by City | - | RS-2 | 9 RIVERDALE | Unverified | - |
| 25-22-313-007-0000 25-34-406-019-0000 | 11757 S STATE ST 13424 S MARYLAND AVE | Owned by City | - | RM-5 RS-2 | 9 WEST PULLMAN 9 RIVERDALE | Unverified Unverified | - |
| 25-28-203-001-0000 | 225 W 119TH ST | Owned by City Owned by City | | B1-1 | 9 WEST PULLMAN | Unverified | |
| 25-03-422-016-0000 | 9347 S LYON AVE | Owned by City | _ | RS-3 | 9 CHATHAM | Unverified | _ |
| 25-15-301-034-0000 | 38 E 108TH ST | Owned by City | _ | RS-3 | 9 ROSELAND | Unverified | _ |
| 25-27-112-015-0000 | 12014 S CALUMET AVE | Owned by City | - | RS-3 | 9 WEST PULLMAN | Unverified | _ |
| 25-34-406-016-0000 | 13412 S MARYLAND AVE | Owned by City | - | RS-2 | 9 RIVERDALE | Unverified | - |
| 25-34-407-009-0000 | 13429 S MARYLAND AVE | Owned by City | - | RS-2 | 9 RIVERDALE | Unverified | |
| 25-15-318-044-0000 | 10937 S MICHIGAN AVE | Owned by City | - | B3-2 | 9 ROSELAND | Unverified | |
| 25-34-305-006-0000 | 327 E 134TH PL | Owned by City | - | RS-2 | 9 RIVERDALE | Unverified | - |
| 25-15-321-018-0000 | 11036 S WABASH AVE | Owned by City | - | B3-2 | 9 ROSELAND | Unverified | - |
| 25-34-314-027-0000 | 549 E 134TH ST | Owned by City | - | M1-1 | 9 RIVERDALE | Unverified | - |
| 25-34-404-013-0000 | 13412 S CORLISS AVE | Owned by City | - | RS-2 | 9 RIVERDALE | Unverified | - |
| 25-27-107-015-0000 | 355 E 119TH PL | Owned by City | - | RS-3 | 9 WEST PULLMAN | Unverified | - |
| 25-34-403-037-0000 | 644 E 134TH PL | Owned by City | - | RS-2 | 9 RIVERDALE | Unverified | |
| 25-28-204-023-0000 | 11914 S LA SALLE ST | Owned by City | - | RS-3 | 9 WEST PULLMAN | Unverified | - |
| 25-09-427-039-0000 | 142 W 103RD ST | Owned by City | - | B3-1 | 9 ROSELAND | Unverified | - |
| 25-28-223-009-0000 | 12131 S LAFAYETTE AVE | Owned by City | - | RS-2 | 9 WEST PULLMAN | Partially Verified | - |
| 25-15-320-013-0000 | 38 E 110TH PL | Owned by City | - | B3-2 | 9 ROSELAND | Unverified | - |
| 25-27-109-024-0000 | 12000 S MICHIGAN AVE | Owned by City | - | B3-1 | 9 WEST PULLMAN 9 ROSELAND | Unverified | - |
| 25-15-203-033-0000 25-34-406-011-0000 | 631 E 103RD ST 13441 S CORLISS AVE | Owned by City Owned by City | - | B3-1 RS-2 | 9 RIVERDALE | Unverified Unverified | - |
| 25-34-408-002-0000 | 907 E 134TH ST | Owned by City | - | RS-2 | 9 RIVERDALE | Partially Verified | |
| 25-34-101-006-0000 | 13327 S INDIANA AVE | Owned by City | | RS-2 | 9 RIVERDALE | Unverified | |
| 26-05-108-041-0000 | 3252 E 91ST ST | Owned by City | _ | RS-2 | 10 SOUTH CHICAGO | Unverified | _ |
| 26-06-209-021-0000 | 8849 S EXCHANGE AVE | Owned by City | Υ | RT-4 | 10 SOUTH CHICAGO | Partially Verified | - |
| 25-12-442-041-0000 | 10452 S HOXIE AVE | Owned by City | Y | RS-3 | 10 SOUTH DEERING | Partially Verified | - |
| 26-07-161-013-0000 | 10029 S COMMERCIAL AVE | Owned by City | - | RS-2 | 10 SOUTH DEERING | Verified | 7/9/2002 - |
| 26-06-419-027-0000 | 9372 S BRANDON AVE | Owned by City | _ | RS-2 | 10 SOUTH CHICAGO | Partially Verified | _ |
| | 3372 3 BRANDON AVE | | | | | | |
| 26-05-105-044-0000 | 3320 E 90TH ST | Owned by City | - | RS-2 | 10 SOUTH CHICAGO | Verified | 6/3/2002 - |
| | | | - | RS-2 RS-2 | | | 6/3/2002 - 7/9/2002 - |
| 26-05-105-044-0000 | 3320 E 90TH ST | Owned by City Owned by City Owned by City | - | | 10 SOUTH CHICAGO | Verified | |
| 26-05-105-044-0000 26-07-161-016-0000 | 3320 E 90TH ST 10037 S COMMERCIAL AVE | Owned by City Owned by City | - - - | RS-2 RS-2 B3-2 | 10 SOUTH CHICAGO 10 SOUTH DEERING | Verified Verified | 7/9/2002 - |
| 26-05-105-044-0000 26-07-161-016-0000 26-05-113-011-0000 21-31-422-035-0000 21-31-422-038-0000 | 3320 E 90TH ST 10037 S COMMERCIAL AVE 3329 E 91ST ST 2810 E 87TH ST 2818 E 87TH ST | Owned by City Owned by City Owned by City Owned by City Owned by City | - - - | RS-2 RS-2 B3-2 B3-2 | 10 SOUTH CHICAGO 10 SOUTH DEERING 10 SOUTH CHICAGO 10 SOUTH CHICAGO 10 SOUTH CHICAGO | Verified Verified Partially Verified Unverified Unverified | 7/9/2002 - |
| 26-05-105-044-0000 26-07-161-016-0000 26-05-113-011-0000 21-31-422-035-0000 21-31-422-038-0000 26-06-225-012-0000 | 3320 E 90TH ST 10037 S COMMERCIAL AVE 3329 E 91ST ST 2810 E 87TH ST 2818 E 87TH ST 9004 S BALTIMORE AVE | Owned by City Owned by City Owned by City Owned by City Owned by City Owned by City | - | RS-2 RS-2 B3-2 B3-2 RT-4 | 10 SOUTH CHICAGO 10 SOUTH DEERING 10 SOUTH CHICAGO 10 SOUTH CHICAGO 10 SOUTH CHICAGO 10 SOUTH CHICAGO | Verified Verified Partially Verified Unverified Unverified Unverified | 7/9/2002 - |
| 26-05-105-044-0000 26-07-161-016-0000 26-05-113-011-0000 21-31-422-035-0000 21-31-422-038-0000 26-06-225-012-0000 26-06-225-017-0000 | 3320 E 90TH ST 10037 S COMMERCIAL AVE 3329 E 915T ST 2810 E 87TH ST 2818 E 87TH ST 9004 S BALTIMORE AVE 9114 S BALTIMORE AVE | Owned by City | - - - - - | RS-2 RS-2 B3-2 B3-2 RT-4 B1-5 | 10 SOUTH CHICAGO 10 SOUTH DEERING 10 SOUTH CHICAGO | Verified Verified Partially Verified Unverified Unverified Unverified Unverified Unverified | 7/9/2002 - |
| 26-05-105-044-0000 26-07-161-016-0000 26-05-113-011-0000 21-31-422-035-0000 21-31-422-038-0000 26-06-225-012-0000 26-06-225-017-0000 26-06-225-024-0000 | 3320 E 90TH ST 10037 S COMMERCIAL AVE 3329 E 91ST ST 2810 E 87TH ST 2818 E 87TH ST 9004 S BALTIMORE AVE 9014 S BALTIMORE AVE 9036 S BALTIMORE AVE | Owned by City | - | RS-2 RS-2 B3-2 B3-2 RT-4 B1-5 RT-4 | 10 SOUTH CHICAGO 10 SOUTH DEERING 10 SOUTH CHICAGO | Verified Verified Partially Verified Unverified Unverified Unverified Unverified Unverified | 7/9/2002 - |
| 26-05-105-044-0000 26-07-161-016-0000 26-05-113-011-0000 21-31-422-035-0000 21-31-422-038-0000 26-06-225-012-0000 26-06-225-012-0000 26-06-225-012-0000 26-05-102-034-0000 | 3320 E 90TH ST 10037 S COMMERCIAL AVE 3329 E 91ST ST 2810 E 87TH ST 2818 E 87TH ST 9004 S BALTIMORE AVE 9114 S BALTIMORE AVE 9036 S BALTIMORE AVE 8828 S BUFFALO AVE | Owned by City Owned by City | - | RS-2 RS-2 B3-2 B3-2 RT-4 B1-5 RT-4 RT-3.5 | 10 SOUTH CHICAGO 10 SOUTH DEERING 10 SOUTH CHICAGO | Verified Verified Partially Verified Unverified Unverified Unverified Unverified Unverified Unverified | 7/9/2002 - |
| 26-05-105-044-0000 26-07-161-016-0000 26-07-161-011-0000 21-31-422-035-0000 21-31-422-035-0000 26-06-225-012-0000 26-06-225-012-0000 26-06-225-024-0000 26-05-102-034-0000 26-05-108-025-0000 | 3320 E 90TH ST 10037 S COMMERCIAL AVE 3329 E 91ST ST 2810 E 87TH ST 2818 E 87TH ST 9004 S BALTIMORE AVE 9114 S BALTIMORE AVE 9036 S BALTIMORE AVE 9036 S BALTIMORE AVE 9016 S BUFFALO AVE | Owned by City Owned by City | - - - - | RS-2 RS-2 B3-2 B3-2 RT-4 B1-5 RT-4 RT-3.5 RS-3 | 10 SOUTH CHICAGO 10 SOUTH DEERING 10 SOUTH CHICAGO | Verified Verified Partially Verified Unverified Unverified Unverified Unverified Unverified Unverified Unverified Unverified Unverified | 7/9/2002 - |
| 26-05-105-044-0000 26-07-161-016-0000 26-05-113-011-0000 21-31-422-035-0000 21-31-422-038-0000 26-06-225-012-0000 26-06-225-017-0000 26-06-225-024-0000 26-05-102-034-0000 26-05-102-034-0000 26-05-109-028-0000 | 3320 E 90TH ST 10037 S COMMERCIAL AVE 3329 E 915T ST 2810 E 87TH ST 2818 E 87TH ST 9004 S BALTIMORE AVE 9114 S BALTIMORE AVE 9036 S BALTIMORE AVE 8828 S BUFFALO AVE 9016 S BUFFALO AVE 3300 E 915T ST | Owned by City Owned by City | - | RS-2 RS-2 B3-2 B3-2 RT-4 B1-5 RT-4 RT-3.5 RS-3 RS-2 | 10 SOUTH CHICAGO 10 SOUTH DEERING 10 SOUTH CHICAGO | Verified Verified Partially Verified Unverified | 7/9/2002 - |
| 26-05-105-044-0000 26-07-161-016-0000 26-07-161-011-0000 21-31-422-035-0000 21-31-422-035-0000 26-06-225-012-0000 26-06-225-017-0000 26-06-225-012-0000 26-05-102-034-0000 26-05-108-025-0000 26-05-109-028-0000 26-05-109-032-0000 | 3320 E 90TH ST 10037 S COMMERCIAL AVE 3329 E 91ST ST 2810 E 87TH ST 2818 E 87TH ST 2818 E 87TH ST 9004 S BALTIMORE AVE 9114 S BALTIMORE AVE 9036 S BALTIMORE AVE 8228 S BUFFALO AVE 9016 S BUFFALO AVE 3300 E 91ST ST 3310 E 91ST ST | Owned by City Owned by City | - - - - | RS-2 RS-2 B3-2 B3-2 RT-4 B1-5 RT-4 RT-3.5 RS-3 RS-2 RS-2 | 10 SOUTH CHICAGO 10 SOUTH DEERING 10 SOUTH CHICAGO | Verified Verified Partially Verified Unverified | 7/9/2002 - |
| 26-05-105-044-0000 26-07-161-016-0000 26-07-161-016-0000 21-31-422-035-0000 21-31-422-035-0000 26-06-225-012-0000 26-06-225-012-0000 26-06-225-024-0000 26-05-102-034-0000 26-05-109-028-0000 26-05-109-028-0000 26-05-109-028-0000 26-05-109-028-0000 26-05-109-028-0000 | 3320 E 90TH ST 10037 S COMMERCIAL AVE 3329 E 91ST ST 2810 E 87TH ST 2818 E 87TH ST 9004 S BALTIMORE AVE 9114 S BALTIMORE AVE 9036 S BALTIMORE AVE 9036 S BALTIMORE AVE 8228 S BUFFALO AVE 3300 E 91ST ST 3310 E 91ST ST 3240 E 89TH ST | Owned by City | - - - - | RS-2 RS-2 B3-2 B3-2 RT-4 B1-5 RT-4 RT-3.5 RS-3 RS-2 RS-2 RT-4 | 10 SOUTH CHICAGO 10 SOUTH DEERING 10 SOUTH CHICAGO | Verified Verified Partially Verified Unverified | 7/9/2002 - |
| 26-05-105-044-0000 26-07-161-016-00000 26-07-161-011-00000 21-31-422-035-0000 21-31-422-038-0000 26-06-225-012-0000 26-06-225-017-0000 26-06-225-024-0000 26-05-102-034-0000 26-05-102-034-0000 26-05-109-032-0000 26-05-109-032-00000 26-05-109-032-00000 26-05-103-031-0000000000000000000000000000 | 3320 E 90TH ST 10037 S COMMERCIAL AVE 3329 E 91ST ST 2810 E 87TH ST 2818 E 87TH ST 9004 S BALTIMORE AVE 9114 S BALTIMORE AVE 9036 S BALTIMORE AVE 8828 S BUFFALO AVE 8828 S BUFFALO AVE 3300 E 91ST ST 3310 E 91ST ST 3240 E 89TH ST 8835 S BUFFALO AVE | Owned by City | - - - - | RS-2 RS-2 B3-2 B3-2 RT-4 B1-5 RT-4 RT-3.5 RS-3 RS-2 RS-2 RT-4 RT-3.5 | 10 SOUTH CHICAGO 10 SOUTH CHECAGO 10 SOUTH CHICAGO | Verified Verified Partially Verified Unverified | 7/9/2002 - |
| 26-05-105-044-0000 26-07-161-016-0000 26-07-161-016-0000 21-31-422-035-0000 21-31-422-035-0000 26-06-225-012-0000 26-06-225-012-0000 26-06-225-024-0000 26-05-102-034-0000 26-05-109-028-0000 26-05-109-028-0000 26-05-109-028-0000 26-05-109-028-0000 26-05-109-028-0000 | 3320 E 90TH ST 10037 S COMMERCIAL AVE 3329 E 91ST ST 2810 E 87TH ST 2818 E 87TH ST 9004 S BALTIMORE AVE 9114 S BALTIMORE AVE 9036 S BALTIMORE AVE 9036 S BALTIMORE AVE 8228 S BUFFALO AVE 3300 E 91ST ST 3310 E 91ST ST 3240 E 89TH ST | Owned by City | - - - - | RS-2 RS-2 B3-2 B3-2 RT-4 B1-5 RT-4 RT-3.5 RS-3 RS-2 RS-2 RT-4 | 10 SOUTH CHICAGO 10 SOUTH DEERING 10 SOUTH CHICAGO | Verified Verified Partially Verified Unverified | 7/9/2002 - |
| 26-05-105-044-0000 26-07-161-016-0000 26-07-161-011-0000 21-31-422-035-0000 21-31-422-035-0000 26-06-225-012-0000 26-06-225-017-0000 26-06-225-017-0000 26-05-102-034-0000 26-05-108-025-0000 26-05-109-028-0000 26-05-109-028-0000 26-05-109-032-0000 26-05-103-014-0000 26-05-103-015-0000 | 3320 E 90TH ST 10037 S COMMERCIAL AVE 3329 E 91ST ST 2810 E 87TH ST 2818 E 87TH ST 2818 E 87TH ST 9004 S BALTIMORE AVE 9114 S BALTIMORE AVE 9036 S BALTIMORE AVE 8282 S BUFFALO AVE 3300 E 91ST ST 3310 E 91ST ST 3240 E 89TH ST 8835 S BUFFALO AVE | Owned by City | - - - - | RS-2 RS-2 B3-2 B3-2 RT-4 B1-5 RT-4 RT-3.5 RS-3 RS-2 RS-2 RT-4 RT-3.5 RT-3.5 | 10 SOUTH CHICAGO 10 SOUTH DERRING 10 SOUTH CHICAGO | Verified Verified Partially Verified Unverified | 7/9/2002 - |
| 26-05-105-044-0000 26-07-161-016-0000 26-07-161-016-0000 21-31-422-035-0000 21-31-422-035-0000 21-31-422-038-0000 26-06-225-012-0000 26-06-225-012-0000 26-05-103-034-0000 26-05-109-028-0000 26-05-109-028-0000 26-05-103-015-0000 26-05-103-015-0000 26-05-103-015-0000 26-05-103-015-0000 | 3320 E 90TH ST 10037 S COMMERCIAL AVE 3329 E 91ST ST 2810 E 87TH ST 2818 E 87TH ST 9004 S BALTIMORE AVE 9114 S BALTIMORE AVE 9016 S BALTIMORE AVE 9016 S BALTIMORE AVE 9016 S BUFFALO AVE 3300 E 91ST ST 3310 E 91ST ST 3240 E 89TH ST 8835 S BUFFALO AVE 8837 S BUFFALO AVE 8837 S BUFFALO AVE | Owned by City | - - - - | RS-2 RS-2 B3-2 B3-2 RT-4 B1-5 RT-4 RT-3.5 RS-3 RS-2 RS-2 RT-4 RT-3.5 RT-3.5 | 10 SOUTH CHICAGO 10 SOUTH CHECAGO 10 SOUTH CHICAGO | Verified Verified Partially Verified Unverified | 7/9/2002 - |
| 26-05-105-044-0000 26-07-161-016-00000 26-07-161-011-00000 21-31-422-038-0000 21-31-422-038-0000 26-06-225-012-0000 26-06-225-017-0000 26-06-225-024-0000 26-05-108-025-0000 26-05-108-025-0000 26-05-109-032-0000 26-05-109-032-0000 26-05-103-018-0000 26-05-103-018-0000 26-05-103-018-0000 26-05-103-018-0000 26-05-103-018-0000 | 3320 E 90TH ST 10037 S COMMERCIAL AVE 3329 E 91ST ST 2810 E 87TH ST 2818 E 87TH ST 9004 S BALTIMORE AVE 9114 S BALTIMORE AVE 9036 S BALTIMORE AVE 8828 S BUFFALO AVE 9300 E 91ST ST 3310 E 91ST ST 3310 E 91ST ST 8835 S BUFFALO AVE 8837 S BUFFALO AVE 8837 S BUFFALO AVE 8837 S BUFFALO AVE | Owned by City | - - - - | RS-2 RS-2 RS-2 RS-2 RT-4 B1-5 RT-4 RT-3.5 RS-3 RS-2 RS-2 RT-4 RT-3.5 RT-3.5 RT-3.5 | 10 SOUTH CHICAGO | Verified Verified Verified Unverified | 7/9/2002 - |
| 26-05-105-044-0000 26-07-161-016-0000 26-07-161-011-0000 21-31-422-035-0000 21-31-422-035-0000 26-06-225-012-0000 26-06-225-017-0000 26-06-225-012-0000 26-05-108-025-0000 26-05-108-025-0000 26-05-109-028-0000 26-05-109-028-0000 26-05-109-032-0000 26-05-103-015-0000 26-05-103-015-0000 26-05-103-015-0000 26-05-103-015-0000 26-05-103-015-0000 26-05-103-015-0000 26-05-103-015-0000 26-05-103-015-0000 26-05-103-015-0000 | 3320 E 90TH ST 10037 S COMMERCIAL AVE 3329 E 91ST ST 2810 E 87TH ST 2818 E 87TH ST 2818 E 87TH ST 9004 S BALTIMORE AVE 9114 S BALTIMORE AVE 9016 S BALTIMORE AVE 9036 S BALTIMORE AVE 9036 S BUFFALO AVE 9036 S BUFFALO AVE 3006 E 91ST ST 3310 E 91ST ST 3240 E 99TH ST 3240 E 99TH ST 8835 S BUFFALO AVE 8837 S BUFFALO AVE 8837 S BUFFALO AVE 8837 S BUFFALO AVE 8827 S BUFFALO AVE 8929 S BALTIMORE AVE 8931 S BALTIMORE AVE | Owned by City | | RS-2 RS-2 B3-2 RT-4 B1-5 RT-4 RT-3.5 RS-3 RS-2 RS-2 RT-4 RT-3.5 RT-3.5 RT-3.5 RT-3.5 RT-3.5 RT-3.5 | 10 SOUTH CHICAGO 10 SOUTH CHERING 10 SOUTH CHICAGO | Verified Verified Partially Verified Unverified | 7/9/2002 - |
| 26-05-105-044-0000 26-07-161-016-0000 26-07-161-016-0000 21-31-422-035-0000 21-31-422-035-0000 21-31-422-035-0000 26-06-225-012-0000 26-06-225-012-0000 26-05-108-025-0000 26-05-108-025-0000 26-05-109-028-0000 26-05-109-028-0000 26-05-109-032-0000 26-05-103-015-0000 26-05-103-015-0000 26-05-103-015-0000 26-05-103-015-0000 26-05-103-015-0000 26-05-103-015-0000 26-06-219-007-0000 26-06-219-008-0000 26-06-219-008-0000 26-06-219-016-0000 | 3320 E 90TH ST 10037 S COMMERCIAL AVE 3329 E 91ST ST 2810 E 87TH ST 2818 E 87TH ST 2818 E 87TH ST 9004 S BALTIMORE AVE 9114 S BALTIMORE AVE 9036 S BALTIMORE AVE 828 S BUFFALO AVE 9036 S BUFFALO AVE 3300 E 91ST ST 3310 E 91ST ST 3240 E 89TH ST 8835 S BUFFALO AVE 8833 S BUFFALO AVE 8833 S BUFFALO AVE 8833 S BUFFALO AVE 8833 S BUFFALO AVE 8834 S BUFFALO AVE 8835 S BUFFALO AVE 8837 S BUFFALO AVE 8837 S BUFFALO AVE 8837 S BUFFALO AVE 8837 S BUFFALO AVE 8839 S BUFFALO AVE | Owned by City | | RS-2 RS-2 RS-2 B3-2 RT-4 B1-5 RT-4 RT-3.5 RS-2 RS-2 RS-2 RT-3.5 RT-3.5 RT-3.5 RT-3.5 RT-4 RT-4 RT-4 | 10 SOUTH CHICAGO 10 SOUTH DETRING 10 SOUTH CHICAGO | Verified Verified Partially Verified Unverified | 7/9/2002 - |
| 26-05-105-044-0000 26-07-161-016-00000 26-07-161-016-00000 21-31-422-035-00000 21-31-422-035-00000 21-31-422-038-00000 26-06-225-012-00000 26-06-225-012-00000 26-05-103-034-00000 26-05-109-028-00000 26-05-109-028-00000 26-05-103-018-00000 26-05-103-018-000000 26-05-103-018-0000000000000000000000000000000 | 3320 E 90TH ST 10037 S COMMERCIAL AVE 3329 E 91ST ST 2810 E 87TH ST 2818 E 87TH ST 9004 S BALTIMORE AVE 9114 S BALTIMORE AVE 9114 S BALTIMORE AVE 9016 S BALTIMORE AVE 9016 S BUFFALO AVE 3300 E 91ST ST 3310 E 91ST ST 3240 E 89TH ST 8835 S BUFFALO AVE 8843 S BUFFALO AVE 8857 S BUFFALO AVE 8857 S BUFFALO AVE 8857 S BUFFALO AVE 8859 S BALTIMORE AVE 8931 S BALTIMORE AVE 8939 S BRANDON AVE 8906 S BURLEY AVE | Owned by City | | RS-2 RS-2 RS-2 RS-2 RT-4 RT-3.5 RS-3 RS-2 RS-2 RT-3.5 RT-3.5 RT-3.5 RT-3.5 RT-4 RT-4 RT-4 RT-4 RT-4 | 10 SOUTH CHICAGO | Verified Verified Partially Verified Unverified | 7/9/2002 - |
| 26-05-105-044-0000 26-07-161-016-0000 26-07-161-016-0000 21-31-422-035-0000 21-31-422-035-0000 25-06-225-012-0000 26-06-225-012-0000 26-06-225-012-0000 26-05-102-034-0000 26-05-102-034-0000 26-05-102-034-0000 26-05-103-016-0000 26-05-103-016-0000 26-05-103-016-0000 26-05-103-016-0000 26-05-103-016-0000 26-06-219-016-0000 26-06-219-016-0000 26-06-219-016-0000 26-06-220-015-0000 26-06-220-015-0000 26-06-220-015-0000 26-06-220-015-0000 | 3320 E 90TH ST 10037 S COMMERCIAL AVE 3329 E 91ST ST 2810 E 87TH ST 2818 E 87TH ST 2818 E 87TH ST 9004 S BALTIMORE AVE 9114 S BALTIMORE AVE 9016 S BALTIMORE AVE 9036 S BALTIMORE AVE 9036 S BUFFALO AVE 9036 S BUFFALO AVE 300 E 91ST ST 3310 E 91ST ST 3310 E 91ST ST 3240 E 98TH ST 3240 E 98TH ST 3240 E 98TH ST 8833 S BUFFALO AVE 8833 S BUFFALO AVE 8833 S BUFFALO AVE 8834 S BUFFALO AVE 8836 S BUFFALO AVE 8893 S BALTIMORE AVE 8991 S BALTIMORE AVE 8939 S BALTIMORE AVE 8939 S BRANDON AVE 8939 S BRANDON AVE 8939 S BRANDON AVE 8936 S BURLEY AVE | Owned by City | | RS-2 RS-2 RS-2 RT-4 RT-4 RT-3.5 RS-2 RS-2 RS-2 RT-4 RT-3.5 RT-3.5 RT-3.5 RT-3.5 RT-3.5 RT-4 RT-4 RT-4 RT-4 | 10 SOUTH CHICAGO 10 SOUTH DEERING 10 SOUTH CHICAGO | Verified Verified Partially Verified Unverified | 7/9/2002 - |
| 26-05-105-044-0000 26-07-161-016-00000 26-07-161-011-000000000000000000000000000 | 3320 E 90TH ST 10037 S COMMERCIAL AVE 3329 E 91ST ST 2810 E 87TH ST 2818 E 87TH ST 2818 E 87TH ST 9004 S BALTIMORE AVE 9114 S BALTIMORE AVE 9114 S BALTIMORE AVE 9036 S BALTIMORE AVE 9036 S BALTIMORE AVE 9036 S BUTFALO AVE 3300 E 91ST ST 3310 E 91ST ST 3240 E 89TH ST 8835 S BUFFALO AVE 8837 S BUFFALO AVE 8833 S BUFFALO AVE 8833 S BUFFALO AVE 8833 S BUFFALO AVE 8837 S BUFFALO AVE 8837 S BUFFALO AVE 8837 S BUFFALO AVE 8939 S BALTIMORE AVE 8939 S BALTIMORE AVE 8939 S BRANDON AVE 8906 S BURLEY AVE 8906 S BURLEY AVE 8926 S BURLEY AVE | Owned by City | | RS-2 RS-2 RS-2 R3-2 RT-4 RT-3.5 RS-3 RS-2 RS-2 RT-4 RT-3.5 RT-3.5 RT-3.5 RT-3.5 RT-4 RT-4 RT-4 RT-4 RT-4 RT-4 RT-4 RT-4 | 10 SOUTH CHICAGO 10 SOUTH CHERING 10 SOUTH CHICAGO | Verified Verified Verified Partially Verified Unverified | 7/9/2002 - |
| 26-05-105-044-0000 26-07-161-016-00000 26-07-161-016-000000 21-31-422-035-00000 21-31-422-035-00000 21-31-422-038-00000 26-06-225-012-00000 26-06-225-012-00000 26-05-103-00000000000000000000000000000000 | 3320 E 90TH ST 10037 S COMMERCIAL AVE 3329 E 91ST ST 2810 E 87TH ST 2818 E 87TH ST 2818 E 87TH ST 9004 S BALTIMORE AVE 9114 S BALTIMORE AVE 9016 S BALTIMORE AVE 9016 S BUFFALO AVE 3300 E 91ST ST 3310 E 91ST ST 3240 E 89TH ST 8835 S BUFFALO AVE 8843 S BUFFALO AVE 8857 S BUFFALO AVE 8859 S BALTIMORE AVE 8931 S BALTIMORE AVE 8931 S BALTIMORE AVE 8935 S BRANDON AVE 8906 S BURLEY AVE 8942 S BURLEY AVE 8942 S BURLEY AVE 8942 S BURLEY AVE | Owned by City | | RS-2 RS-2 RS-2 R3-2 RT-4 RT-3.5 RS-3 RS-2 RS-2 RS-2 RT-4 RT-3.5 RT-3.5 RT-3.5 RT-3.5 RT-4 RT-4 RT-4 RT-4 RT-4 RT-4 RT-4 RT-4 | 10 SOUTH CHICAGO | Verified Verified Verified Partially Verified Unverified | 7/9/2002 - |
| 26-05-105-044-0000 26-07-161-016-0000 26-07-161-016-0000 21-31-422-035-0000 21-31-422-035-0000 25-06-225-012-0000 26-06-225-012-0000 26-06-225-012-0000 26-05-102-034-0000 26-05-109-028-0000 26-05-109-028-0000 26-05-109-032-0000 26-05-103-014-0000 26-05-103-014-0000 26-05-103-014-0000 26-05-103-015-0000 26-06-219-016-0000 26-06-219-016-0000 26-06-219-016-0000 26-06-220-013-0000 26-06-220-013-0000 26-06-220-013-0000 26-06-220-013-0000 26-06-220-013-0000 26-06-220-013-0000 26-06-220-013-0000 26-06-220-013-0000 26-06-220-013-0000 26-06-220-013-0000 26-06-219-016-0000 26-06-219-016-0000 26-06-219-016-0000 26-06-219-016-0000 26-06-219-016-0000 26-06-219-016-0000 26-06-219-016-0000 26-06-113-017-0000 | 3320 E 90TH ST 10037 S COMMERCIAL AVE 3329 E 91ST ST 2810 E 87TH ST 2818 E 87TH ST 2818 E 87TH ST 9004 S BALTIMORE AVE 9114 S BALTIMORE AVE 9036 S BALTIMORE AVE 9036 S BALTIMORE AVE 8828 S BUFFALO AVE 9036 S BUFFALO AVE 3030 E 91ST ST 3310 E 91ST ST 3240 E 89TH ST 3240 E 89TH ST 8835 S BUFFALO AVE 8837 S BUFFALO AVE 8833 S BUFFALO AVE 8833 S BUFFALO AVE 8834 S BUFFALO AVE 8835 S BUFFALO AVE 8835 S BUFFALO AVE 8931 S BALTIMORE AVE 8931 S BALTIMORE AVE 8931 S BALTIMORE AVE 8931 S BRANDON AVE 8936 S BURLEY AVE 8942 S BURLEY AVE 8942 S BURLEY AVE 8942 S BURLEY AVE 9136 S MACKINAW AVE 3112 E 92ND ST | Owned by City | | RS-2 RS-2 RS-2 RT-4 RT-4 RT-3.5 RS-2 RS-2 RS-2 RT-4 RT-3.5 RT-3.5 RT-3.5 RT-4 RT-4 RT-4 RT-4 RT-4 RT-4 RT-4 RT-4 | 10 SOUTH CHICAGO | Verified Verified Verified Partially Verified Unverified | 7/9/2002 - |
| 26-05-105-044-0000 26-07-161-016-00000 26-07-161-016-000000000000000000000000000 | 3320 E 90TH ST 10037 S COMMERCIAL AVE 3329 E 91ST ST 2810 E 87TH ST 2818 E 87TH ST 2818 E 87TH ST 9004 S BALTIMORE AVE 9114 S BALTIMORE AVE 9016 S BALTIMORE AVE 8328 S BUFFALO AVE 3300 E 91ST ST 3310 E 91ST ST 3240 E 89TH ST 8835 S BUFFALO AVE 8833 S BUFFALO AVE 8833 S BUFFALO AVE 8843 S BUFFALO AVE 8843 S BUFFALO AVE 8843 S BUFFALO AVE 8843 S BUFFALO AVE 8891 S BUFFALO AVE 8931 S BALTIMORE AVE 8931 S BALTIMORE AVE 8932 S BALTIMORE AVE 8935 S BALTIMORE AVE 8936 S BURLEY AVE 8942 S BURLEY AVE 8942 S BURLEY AVE 8942 S BURLEY AVE 8943 S BARADON AVE 8943 S BURLEY AVE 8943 S BURLEY AVE 8943 S BURLEY AVE 8943 S BURLEY AVE | Owned by City | | RS-2 RS-2 RS-2 R3-2 RT-4 RT-3.5 RS-3 RS-2 RS-2 RT-4 RT-3.5 RT-3.5 RT-3.5 RT-3.5 RT-4 RT-4 RT-4 RT-4 RT-4 RT-4 RT-4 RT-4 | 10 SOUTH CHICAGO 10 SOUTH CHERING 10 SOUTH CHICAGO | Verified Verified Verified Partially Verified Unverified | 7/9/2002 - |
| 26-05-105-044-0000 26-07-161-016-00000 26-07-161-016-00000 21-31-422-035-00000 21-31-422-035-00000 21-31-422-038-00000 26-06-225-012-00000 26-06-225-012-00000 26-05-103-034-00000 26-05-109-028-00000 26-05-109-028-00000 26-05-103-018-00000 26-05-103-018-000000 26-05-103-018-00000 26-05-103-018-00000 26-05-103-018-000000 26-06-219-018-000000 26-06-219-018-000000000000000000000000000000000 | 3320 E 90TH ST 10037 S COMMERCIAL AVE 3329 E 91ST ST 2810 E 87TH ST 2818 E 87TH ST 2818 E 87TH ST 9004 S BALTIMORE AVE 9114 S BALTIMORE AVE 9016 S BALTIMORE AVE 9016 S BUFFALO AVE 3300 E 91ST ST 3310 E 91ST ST 3240 E 89TH ST 8835 S BUFFALO AVE 8843 S BUFFALO AVE 8847 S BUFFALO AVE 8857 S BUFFALO AVE 8857 S BUFFALO AVE 8857 S BUFFALO AVE 8931 S BALTIMORE AVE 8931 S BALTIMORE AVE 8931 S BALTIMORE AVE 8936 S BANDON AVE 8906 S BURLEY AVE 8942 S BURLEY AVE 9136 S MACKINAW AVE 3312 E 92ND ST 8901 S MACKINAW AVE 8315 S BURLEY AVE | Owned by City | | RS-2 RS-2 RS-2 R3-2 RT-4 RT-3.5 RS-3 RS-2 RS-2 RS-2 RT-4 RT-3.5 RT-3.5 RT-3.5 RT-3.5 RT-4 RT-4 RT-4 RT-4 RT-4 RT-4 RT-4 RT-4 | 10 SOUTH CHICAGO | Verified Verified Verified Partially Verified Unverified | 7/9/2002 - |
| 26-05-105-044-0000 26-07-161-016-0000 26-07-161-016-0000 21-31-422-035-0000 21-31-422-035-0000 21-31-422-038-0000 26-06-225-017-0000 26-06-225-017-0000 26-05-102-034-0000 26-05-102-034-0000 26-05-109-028-0000 26-05-109-028-0000 26-05-109-028-0000 26-05-103-014-0000 26-05-103-014-0000 26-05-103-018-0000 26-05-103-018-0000 26-06-219-007-0000 26-06-219-016-0000 26-06-220-018-0000 26-06-220-018-0000 26-06-220-018-0000 26-06-220-018-0000 26-06-220-018-0000 26-06-219-018-0000 26-06-219-018-0000 26-06-219-018-0000 26-05-113-037-0000 26-05-113-037-0000 26-05-113-037-0000 26-05-113-037-0000 26-05-113-037-0000 26-05-110-010-0000 21-33-23-01-019-0000 | 3320 E 90TH ST 10037 S COMMERCIAL AVE 3329 E 91ST ST 2810 E 87TH ST 2818 E 87TH ST 2818 E 87TH ST 9004 S BALTIMORE AVE 9114 S BALTIMORE AVE 9036 S BALTIMORE AVE 9036 S BALTIMORE AVE 8828 S BUFFALO AVE 9036 S BUFFALO AVE 3030 E 91ST ST 3310 E 91ST ST 3240 E 89TH ST 3240 E 89TH ST 8835 S BUFFALO AVE 8837 S BUFFALO AVE 8833 S BUFFALO AVE 8833 S BUFFALO AVE 8834 S BUFFALO AVE 8835 S BUFFALO AVE 8837 S BUFFALO AVE 8939 S BALTIMORE AVE 8931 S BALTIMORE AVE 8939 S BRANDON AVE 8939 S BRANDON AVE 8936 S BURLEY AVE 8942 S BURLEY AVE 8942 S BURLEY AVE 9343 S BURLEY AVE 9345 S BURLEY AVE 9345 S BURLEY AVE 9345 S BURLEY AVE 9345 S BURLEY AVE 9357 S BURLEY AVE 9357 S BURLEY AVE | Owned by City | | RS-2 RS-2 RS-2 RT-4 RT-4 RT-3.5 RS-2 RS-2 RS-2 RT-4 RT-3.5 RT-3.5 RT-3.5 RT-4 RT-4 RT-4 RT-4 RT-4 RT-4 RT-4 RT-4 | 10 SOUTH CHICAGO | Verified Verified Verified Partially Verified Unverified | 7/9/2002 - |
| 26-05-105-044-0000 26-07-161-016-00000 26-07-161-016-000000 21-31-422-035-00000 21-31-422-035-00000 26-06-225-012-00000 26-06-225-012-00000 26-06-225-012-00000 26-05-108-025-00000 26-05-108-025-000000 26-05-109-028-00000 26-05-109-032-00000 26-05-103-015-000000 26-05-103-015-0000000000000000000000000000 | 3320 E 90TH ST 10037 S COMMERCIAL AVE 3329 E 91ST ST 2810 E 87TH ST 2818 E 87TH ST 2818 E 87TH ST 9004 S BALTIMORE AVE 9114 S BALTIMORE AVE 9016 S BALTIMORE AVE 9016 S BUFFALO AVE 3300 E 91ST ST 3310 E 91ST ST 3240 E 89TH ST 8835 S BUFFALO AVE 8837 S BUFFALO AVE 8833 S BUFFALO AVE 8833 S BUFFALO AVE 8833 S BUFFALO AVE 8833 S BUFFALO AVE 8837 S BUFFALO AVE 8931 S BALTIMORE AVE 8931 S BALTIMORE AVE 8931 S BALTIMORE AVE 8939 S BRANDON AVE 8906 S BURLEY AVE 8942 S BURLEY AVE 9942 S BURLEY AVE 9136 S MACKINAW AVE 3375 S BURLEY AVE 9136 S MACKINAW AVE 8337 S BURLEY AVE | Owned by City | | RS-2 RS-2 RS-2 R3-2 RT-4 RT-3.5 RS-3 RS-2 RT-4 RT-3.5 RT-3.5 RT-3.5 RT-3.5 RT-4 RT-4 RT-4 RT-4 RT-4 RS-2 RS-2 RT-4 RT-4 RS-2 RS-2 RT-4 RT-4 RS-2 RS-2 RT-4 RT-4 RS-2 RS-2 RT-4 RT-4 RT-4 RT-4 RT-4 RT-4 RT-4 RT-4 | 10 SOUTH CHICAGO 10 SOUTH DEERING 10 SOUTH CHICAGO | Verified Verified Verified Partially Verified Unverified | 7/9/2002 - |
| 26-05-105-044-0000 26-07-161-016-0000 26-07-161-016-0000 21-31-422-035-0000 21-31-422-035-0000 21-31-422-038-0000 26-06-225-017-0000 26-06-225-017-0000 26-05-102-034-0000 26-05-102-034-0000 26-05-109-028-0000 26-05-109-028-0000 26-05-109-028-0000 26-05-103-014-0000 26-05-103-014-0000 26-05-103-018-0000 26-05-103-018-0000 26-06-219-007-0000 26-06-219-016-0000 26-06-220-018-0000 26-06-220-018-0000 26-06-220-018-0000 26-06-220-018-0000 26-06-220-018-0000 26-06-219-018-0000 26-06-219-018-0000 26-06-219-018-0000 26-05-113-037-0000 26-05-113-037-0000 26-05-113-037-0000 26-05-113-037-0000 26-05-113-037-0000 26-05-110-010-0000 21-33-23-01-019-0000 | 3320 E 90TH ST 10037 S COMMERCIAL AVE 3329 E 91ST ST 2810 E 87TH ST 2818 E 87TH ST 2818 E 87TH ST 9004 S BALTIMORE AVE 9114 S BALTIMORE AVE 9036 S BALTIMORE AVE 9036 S BALTIMORE AVE 8828 S BUFFALO AVE 9036 S BUFFALO AVE 3030 E 91ST ST 3310 E 91ST ST 3240 E 89TH ST 3240 E 89TH ST 8835 S BUFFALO AVE 8837 S BUFFALO AVE 8833 S BUFFALO AVE 8833 S BUFFALO AVE 8834 S BUFFALO AVE 8835 S BUFFALO AVE 8837 S BUFFALO AVE 8939 S BALTIMORE AVE 8931 S BALTIMORE AVE 8939 S BRANDON AVE 8939 S BRANDON AVE 8936 S BURLEY AVE 8942 S BURLEY AVE 8942 S BURLEY AVE 9343 S BURLEY AVE 9345 S BURLEY AVE 9345 S BURLEY AVE 9345 S BURLEY AVE 9345 S BURLEY AVE 9357 S BURLEY AVE 9357 S BURLEY AVE | Owned by City | | RS-2 RS-2 RS-2 RT-4 RT-4 RT-3.5 RS-2 RS-2 RS-2 RT-4 RT-3.5 RT-3.5 RT-3.5 RT-4 RT-4 RT-4 RT-4 RT-4 RT-4 RT-4 RT-4 | 10 SOUTH CHICAGO | Verified Verified Verified Partially Verified Unverified | 7/9/2002 - |
| 26-05-105-044-0000 26-07-161-016-00000 26-07-161-016-000000 21-31-422-035-00000 21-31-422-035-00000 22-31-422-035-00000 26-06-225-012-00000 26-06-225-012-00000 26-05-108-025-00000 26-05-109-028-00000 26-05-109-028-00000 26-05-109-032-00000 26-05-103-015-00000 26-05-103-015-000000 26-05-103-015-000000 26-05-103-015-0000000000000000000000000000 | 3320 E 90TH ST 10037 S COMMERCIAL AVE 3329 E 91ST ST 2810 E 87TH ST 2818 E 87TH ST 2818 E 87TH ST 9004 S BALTIMORE AVE 9114 S BALTIMORE AVE 9114 S BALTIMORE AVE 9016 S BUFFALO AVE 3300 E 91ST ST 3310 E 91ST ST 3240 E 89TH ST 8835 S BUFFALO AVE 8843 S BUFFALO AVE 8857 S BUFFALO AVE 8857 S BUFFALO AVE 8857 S BUFFALO AVE 8859 S BALTIMORE AVE 8991 S BALTIMORE AVE 8996 S BURLEY AVE 8996 S BURLEY AVE 8996 S BURLEY AVE 9136 S MACKINAW AVE 8337 S COMMERCIAL AVE 8337 S DUFFALO AVE | Owned by City | | RS-2 RS-2 RS-2 R3-2 RT-4 RT-3.5 RS-3 RS-2 RS-2 RT-4 RT-3.5 RT-3.5 RT-3.5 RT-3.5 RT-4 RT-4 RT-4 RT-4 RT-4 RT-4 RT-4 RT-4 | 10 SOUTH CHICAGO | Verified Verified Verified Partially Verified Unverified | 7/9/2002 - |
| 26-05-105-044-0000 26-07-161-016-0000 26-07-161-016-0000 21-31-422-035-0000 21-31-422-035-0000 21-31-422-035-0000 26-06-225-011-0000 26-06-225-012-0000 26-05-102-034-0000 26-05-102-034-0000 26-05-109-028-0000 26-05-109-028-0000 26-05-109-028-0000 26-05-103-014-0000 26-05-103-014-0000 26-05-103-014-0000 26-05-103-015-0000 26-06-219-005-0000 26-06-219-016-0000 26-06-219-016-0000 26-06-220-031-0000 26-06-220-031-0000 26-06-220-031-0000 26-06-219-016-0000 26-06-219-016-0000 26-06-219-016-0000 26-05-113-037-0000 26-05-113-037-0000 26-05-113-037-0000 26-05-113-037-0000 26-05-106-001-0000 21-32-201-019-0000 21-32-201-019-0000 21-32-201-019-0000 21-32-201-019-0000 21-32-205-012-0000 | 3320 E 90TH ST 10037 S COMMERCIAL AVE 3329 E 91ST ST 2810 E 87TH ST 2818 E 87TH ST 2818 E 87TH ST 2818 E 87TH ST 9004 S BALTIMORE AVE 9114 S BALTIMORE AVE 9036 S BALTIMORE AVE 9036 S BALTIMORE AVE 9036 S BALTIMORE AVE 9036 S BUFFALO AVE 9030 E 91ST ST 3300 E 91ST ST 3301 E 91ST ST 3240 E 89TH ST 3240 E 89TH ST 8833 S BUFFALO AVE 8833 S BUFFALO AVE 8833 S BUFFALO AVE 8833 S BUFFALO AVE 8834 S BUFFALO AVE 8834 S BUFFALO AVE 8939 S BALTIMORE AVE 8931 S BALTIMORE AVE 8931 S BALTIMORE AVE 8939 S BALTIMORE AVE 8939 S BRANDON AVE 8936 S BURLEY AVE 8942 S BURLEY AVE 9342 S BURLEY AVE 9342 S BURLEY AVE 9345 S BURLEY AVE 9357 S BURLEY AVE 9357 S BURLEY AVE 9365 S SALTIMORE AVE 8942 S BURLEY AVE 9345 S BURLEY AVE 9345 S BURLEY AVE 9357 S BURLEY AVE | Owned by City | | RS-2 RS-2 RS-2 RT-4 RT-3.5 RS-2 RS-2 RS-2 RS-2 RT-4 RT-3.5 RT-3.5 RT-3.5 RT-4 RT-4 RT-4 RT-4 RT-4 RT-4 RT-4 RT-4 | 10 SOUTH CHICAGO | Verified Verified Verified Partially Verified Unverified | 7/9/2002 - |
| 26-05-105-044-0000 26-07-161-016-00000 26-07-161-016-000000 21-31-422-035-00000 21-31-422-035-00000 21-31-422-035-00000 26-06-225-012-00000 26-06-225-012-00000 26-06-225-012-00000 26-05-108-025-00000 26-05-109-028-00000 26-05-109-028-00000 26-05-109-032-00000 26-05-109-032-00000 26-05-103-015-00000 26-05-103-015-00000 26-05-103-015-00000 26-06-219-007-00000 26-06-219-007-00000 26-06-219-007-00000 26-06-219-007-00000 26-06-219-007-00000 26-06-219-007-000000 26-06-219-007-000000000000000000000000000000000 | 3320 E 90TH ST 10037 S COMMERCIAL AVE 3329 E 91ST ST 2810 E 87TH ST 2818 E 87TH ST 2818 E 87TH ST 9004 S BALTIMORE AVE 9114 S BALTIMORE AVE 9114 S BALTIMORE AVE 9036 S BALTIMORE AVE 9036 S BALTIMORE AVE 9036 S BUFFALO AVE 3300 E 91ST ST 3310 E 91ST ST 3240 E 89TH ST 8835 S BUFFALO AVE 8833 S BUFFALO AVE 8833 S BUFFALO AVE 8833 S BUFFALO AVE 8833 S BUFFALO AVE 8837 S BUFFALO AVE 8837 S BUFFALO AVE 8931 S BALTIMORE AVE 8931 S BALTIMORE AVE 8939 S BRANDON AVE 8906 S BURLEY AVE 8942 S BURLEY AVE 9136 S MACKINAW AVE 3357 S BURLEY AVE 9136 S MACKINAW AVE 3357 S BURLEY AVE 12637 S COMMERCIAL AVE 8343 S BUFFALO AVE | Owned by City | | RS-2 RS-2 RS-2 R3-2 RT-4 RT-3.5 RS-3 RS-2 RT-4 RT-3.5 RT-3.5 RT-3.5 RT-3.5 RT-4 RT-4 RT-4 RT-4 RT-4 RT-4 RT-4 RT-4 | 10 SOUTH CHICAGO 10 SOUTH DEERING 10 SOUTH CHICAGO | Verified Verified Verified Partially Verified Unverified | 7/9/2002 - |
| 26-05-105-044-0000 26-07-161-016-00000 26-07-161-016-000000000000000000000000000 | 3320 E 90TH ST 10037 S COMMERCIAL AVE 3329 E 91ST ST 2810 E 87TH ST 2818 E 87TH ST 2818 E 87TH ST 9004 S BALTIMORE AVE 9114 S BALTIMORE AVE 9114 S BALTIMORE AVE 9036 S BALTIMORE AVE 9036 S BALTIMORE AVE 9036 S BUTFALO AVE 3300 E 91ST ST 3310 E 91ST ST 3240 E 89TH ST 8835 S BUFFALO AVE 8833 S BUFFALO AVE 8833 S BUFFALO AVE 8833 S BUFFALO AVE 8833 S BUFFALO AVE 8837 S BUFFALO AVE 8931 S BALTIMORE AVE 8931 S BALTIMORE AVE 8939 S BRANDON AVE 8906 S BURLEY AVE 8942 S BURLEY AVE 9942 S BURLEY AVE 9316 S MACKINAW AVE 3357 S BURLEY AVE 1363 S BURLEY AVE 12637 S COMMERCIAL AVE 8335 S BURLEY AVE 12637 S COMMERCIAL AVE 8343 S BUFFALO AVE 12637 S COMMERCIAL AVE 8343 S BUFFALO AVE 12637 S COMMERCIAL AVE 8343 S BUFFALO AVE 12637 S COMMERCIAL AVE 8434 S BUFFALO AVE 8403 S BURFALO AVE 8434 S BUFFALO AVE 8434 S BUFFALO AVE 8434 S BUFFALO AVE 8434 S BUFFALO AVE | Owned by City Ow | | RS-2 RS-2 RS-2 R3-2 RT-4 RT-3.5 RS-3 RS-2 RT-4 RT-3.5 RT-3.5 RT-3.5 RT-3.5 RT-3.5 RT-4 RT-4 RT-4 RT-4 RT-4 RS-2 RS-2 RT-4 RT-4 RT-4 RS-2 RT-4 RT-4 RS-2 RT-4 RT-4 RS-2 RT-4 RS-2 RT-4 RT-4 RS-2 RT-4 RT-4 RS-2 RT-4 RT-4 RS-2 RS-2 RT-4 RT-4 RS-2 RS-2 RT-4 RT-4 RS-2 RS-2 RT-4 RT-4 RS-2 RS-2 RT-4 RT-4 RS-2 RS-2 RT-4 RT-4 RS-2 RS-2 RT-4 RT-4 RS-2 RS-2 RT-4 RS-2 RS-2 RT-4 RT-4 RS-2 RS-2 RS-2 RT-4 RS-2 RS-2 RT-4 RS-2 RS-2 RS-2 RS-2 RS-2 RS-2 RS-2 RS-2 | 10 SOUTH CHICAGO 10 SOUTH DEERING 10 SOUTH CHICAGO | Verified Verified Verified Partially Verified Unverified | 7/9/2002 - |
| 26-05-105-044-0000 26-07-161-016-0000 26-07-161-016-0000 21-31-422-035-0000 21-31-422-035-0000 25-06-225-012-0000 26-06-225-012-0000 26-06-225-012-0000 26-05-102-034-0000 26-05-108-025-0000 26-05-109-028-0000 26-05-109-032-0000 26-05-103-014-0000 26-05-103-014-0000 26-05-103-014-0000 26-05-103-015-0000 26-06-219-0000 26-06-219-0000 26-06-219-0000 26-06-219-016-0000 26-06-220-023-0000 26-06-220-031-0000 26-06-220-031-0000 26-06-220-031-0000 26-06-220-031-0000 26-06-220-031-0000 26-06-220-031-0000 26-05-113-037-0000 26-05-110-001-0000 21-32-201-019-0000 21-32-205-015-0000 21-32-205-015-0000 21-32-205-015-0000 21-32-205-015-0000 21-32-205-015-0000 21-32-205-015-0000 21-32-205-015-0000 21-32-205-015-0000 21-32-205-015-0000 21-32-205-015-0000 21-32-205-015-0000 | 3320 E 90TH ST 10037 S COMMERCIAL AVE 3329 E 91ST ST 2810 E 87TH ST 2818 E 87TH ST 2818 E 87TH ST 2818 E 87TH ST 9004 S BALTIMORE AVE 9114 S BALTIMORE AVE 9134 S BALTIMORE AVE 9036 S BALTIMORE AVE 9036 S BUFFALO AVE 9036 S BUFFALO AVE 9036 S BUFFALO AVE 9030 E 91ST ST 3310 E 91ST ST 3300 E 91ST ST 3240 E 99TH ST 3240 E 99TH ST 3240 E 99TH ST 8833 S BUFFALO AVE 8939 S BALTIMORE AVE 8939 S BALTIMORE AVE 8939 S BALTIMORE AVE 8939 S BRANDON AVE 8939 S BRANDON AVE 8942 S BURLEY AVE 9942 S BURLEY AVE 9942 S BURLEY AVE 9331 S BALTIMORE AVE 9335 S BURLEY AVE 9343 S BUFFALO AVE 8343 S BUFFALO AVE 8403 S BURLEY AVE | Owned by City | | RS-2 RS-2 RS-2 RS-2 RT-4 RT-3.5 RS-3 RS-2 RS-2 RT-4 RT-3.5 RT-3.5 RT-3.5 RT-3.5 RT-4 RT-4 RT-4 RT-4 RT-4 RT-4 RT-4 RT-4 | 10 SOUTH CHICAGO | Verified Verified Verified Partially Verified Unverified | 7/9/2002 - |
| 26-05-105-044-0000 26-07-161-016-00000 26-07-161-016-000000000000000000000000000 | 3320 E 90TH ST 10037 S COMMERCIAL AVE 3329 E 91ST ST 2810 E 87TH ST 2818 E 87TH ST 2818 E 87TH ST 2818 E 87TH ST 2818 E 87TH ST 9004 S BALTIMORE AVE 9114 S BALTIMORE AVE 9036 S BALTIMORE AVE 9036 S BALTIMORE AVE 9036 S BALTIMORE AVE 9036 S BUFFALO AVE 3300 E 91ST ST 3310 E 91ST ST 3310 E 91ST ST 3240 E 89TH ST 3240 E 89TH ST 8835 S BUFFALO AVE 8833 S BUFFALO AVE 8833 S BUFFALO AVE 8833 S BUFFALO AVE 8834 S BUFFALO AVE 8837 S BUFFALO AVE 8837 S BUFFALO AVE 8839 S BALTIMORE AVE 8931 S BALTIMORE AVE 8931 S BALTIMORE AVE 8931 S BALTIMORE AVE 8931 S BALTIMORE AVE 8932 S BURLEY AVE 8942 S BURLEY AVE 8942 S BURLEY AVE 9136 S MACKINAW AVE 3337 S BUFFALO AVE 13464 S BUFFALO AVE 13464 S BALTIMORE AVE 8434 S BUFFALO AVE 4408 S BURLEY AVE 4408 S BURLEY AVE 8408 S BURLEY AVE 8408 S BURLEY AVE 8408 S BURLEY AVE | Owned by City | | RS-2 RS-2 RS-2 R3-2 RT-4 RT-3.5 RS-3 RS-2 RS-2 RT-4 RT-3.5 RT-3.5 RT-3.5 RT-3.5 RT-4 RT-4 RT-4 RT-4 RT-4 RT-4 RT-4 RT-4 | 10 SOUTH CHICAGO 10 SOUTH CHERING 10 SOUTH CHICAGO | Verified Verified Partially Verified Unverified | 7/9/2002 - |
| 26-05-105-044-0000 26-07-161-016-00000 26-07-161-016-000000 21-31-422-035-00000 21-31-422-035-00000 26-06-225-012-00000 26-06-225-012-00000 26-06-225-012-00000 26-06-225-012-00000 26-05-108-025-00000 26-05-108-025-00000 26-05-109-028-00000 26-05-109-032-00000 26-05-109-032-00000 26-05-103-015-00000 26-05-103-015-00000 26-05-103-015-00000 26-06-219-007-00000 26-06-219-007-00000 26-06-219-007-00000 26-06-219-007-00000 26-06-219-007-00000 26-06-219-007-00000 26-06-219-007-000000 26-06-219-007-000000000000000000000000000000000 | 3320 E 90TH ST 10037 S COMMERCIAL AVE 3329 E 91ST ST 2810 E 87TH ST 2818 E 87TH ST 2818 E 87TH ST 9004 S BALTIMORE AVE 9114 S BALTIMORE AVE 9114 S BALTIMORE AVE 9036 S BALTIMORE AVE 9036 S BALTIMORE AVE 9036 S BUTFALO AVE 9036 S BUTFALO AVE 90315 ST 3310 E 91ST ST 3240 E 89TH ST 8835 S BUFFALO AVE 8833 S BUFFALO AVE 8931 S BALTIMORE AVE 8931 S BALTIMORE AVE 8931 S BALTIMORE AVE 8939 S BRANDON AVE 8906 S BURLEY AVE 9936 S BURLEY AVE 9336 S BURLEY AVE 9336 S BURLEY AVE 9336 S BURLEY AVE 9337 S BURLEY AVE 9337 S BURLEY AVE 9338 S BUTFALO AVE 8337 S BURLEY AVE 9342 S BURLEY AVE 9342 S BURLEY AVE 9344 S BURLEY AVE 9345 S BURLEY AVE 9346 S BURLEY AVE 12637 S COMMERCIAL AVE 8343 S BUFFALO AVE 13464 S BALTIMORE AVE 8403 S BUFFALO AVE 8434 S BURLEY AVE 9238 S BURLEY AVE 9238 S BURLEY AVE 9238 S BURLEY AVE | Owned by City Ow | | RS-2 RS-2 RS-2 R3-2 RT-4 RT-3.5 RS-3 RS-2 RT-4 RT-3.5 RT-3.5 RT-3.5 RT-3.5 RT-4 RT-4 RT-4 RT-4 RT-4 RT-4 RT-4 RT-4 | 10 SOUTH CHICAGO | Verified Verified Verified Partially Verified Unverified | 7/9/2002 - |
| 26-05-105-044-0000 26-07-161-016-0000 26-07-161-016-0000 21-31-422-035-0000 21-31-422-035-0000 25-06-225-012-0000 26-06-225-012-0000 26-06-225-012-0000 26-05-108-025-0000 26-05-109-028-0000 26-05-109-028-0000 26-05-109-032-0000 26-05-109-032-0000 26-05-103-014-0000 26-05-103-014-0000 26-05-103-014-0000 26-05-103-018-0000 26-06-219-016-0000 26-06-219-016-0000 26-06-219-016-0000 26-06-220-031-0000 26-06-220-031-0000 26-06-220-011-0000 26-06-220-011-0000 26-06-220-011-0000 26-06-220-011-0000 26-06-220-011-0000 26-05-106-001-0000 26-05-106-001-0000 26-05-106-001-0000 21-32-202-016-0000 26-05-106-001-0000 21-32-205-019-0000 21-32-205-019-0000 21-32-205-019-0000 21-32-205-019-0000 21-32-205-019-0000 21-32-205-019-0000 21-32-205-037-0000 26-06-411-037-0000 26-06-411-037-0000 26-06-411-037-0000 26-06-411-037-0000 25-06-411-037-0000 25-06-411-037-0000 25-06-411-037-0000 25-06-411-037-0000 25-06-411-037-0000 25-06-411-037-0000 25-06-411-037-0000 25-06-411-037-0000 25-06-411-037-0000 25-06-411-037-0000 | 3320 E 90TH ST 10037 S COMMERCIAL AVE 3329 E 91ST ST 2810 E 87TH ST 2818 E 87TH ST 2818 E 87TH ST 2818 E 87TH ST 9004 S BALTIMORE AVE 9114 S BALTIMORE AVE 9036 S BALTIMORE AVE 9036 S BALTIMORE AVE 9036 S BUFFALO AVE 9036 S BUFFALO AVE 9036 S BUFFALO AVE 9036 S BUFFALO AVE 9030 E 91ST ST 3310 E 91ST ST 3240 E 99TH ST 3240 E 99TH ST 3240 E 99TH ST 8833 S BUFFALO AVE 8833 S BUFFALO AVE 8833 S BUFFALO AVE 8833 S BUFFALO AVE 8834 S BUFFALO AVE 8939 S BALTIMORE AVE 8939 S BALTIMORE AVE 8939 S BRANDON AVE 8939 S BRANDON AVE 8939 S BRANDON AVE 8936 S BURLEY AVE 8936 S BURLEY AVE 9342 S BURLEY AVE 9342 S BURLEY AVE 9343 S BUFFALO AVE 8343 S BUFFALO AVE 8403 S BURLEY AVE 8404 S BUFFALO AVE 8434 S BUFFALO AVE 8434 S BUFFALO AVE 8408 S BURLEY AVE | Owned by City Ow | | RS-2 RS-2 RS-2 RS-2 RT-4 RT-3.5 RS-3 RS-2 RS-2 RT-4 RT-3.5 RT-3.5 RT-3.5 RT-3.5 RT-4 RT-4 RT-4 RT-4 RT-4 RT-4 RT-4 RT-4 | 10 SOUTH CHICAGO | Verified Verified Verified Partially Verified Unverified | 7/9/2002 - |
| 26-05-105-044-0000 26-07-161-016-00000 26-07-161-016-000000 21-31-422-035-00000 21-31-422-035-00000 21-31-422-038-00000 26-06-225-0112-00000 26-06-225-0112-00000 26-05-108-025-00000 26-05-108-025-00000 26-05-109-028-00000 26-05-109-028-00000 26-05-109-028-00000 26-05-109-0109-000000 26-05-103-0118-00000 26-05-103-0118-00000 26-05-103-0118-00000 26-05-103-0118-00000 26-06-219-007-00000 26-06-219-007-00000 26-06-219-007-00000 26-06-219-007-000000000000000000000000000000000 | 3320 E 90TH ST 10037 S COMMERCIAL AVE 3329 E 91ST ST 2810 E 87TH ST 2818 E 87TH ST 2818 E 87TH ST 2818 E 87TH ST 9004 S BALTIMORE AVE 9114 S BALTIMORE AVE 9036 S BUFFALO AVE 3300 E 91ST ST 3310 E 91ST ST 3240 E 89TH ST 8240 E 89TH ST 8833 S BUFFALO AVE 8833 S BUFFALO AVE 8833 S BUFFALO AVE 8833 S BUFFALO AVE 8834 S BUFFALO AVE 8834 S BUFFALO AVE 8835 S BUFFALO AVE 8837 S BUFFALO AVE 8837 S BUFFALO AVE 8837 S BUFFALO AVE 8931 S BALTIMORE AVE 8931 S BALTIMORE AVE 8931 S BALTIMORE AVE 8931 S BALTIMORE AVE 8932 S BURLEY AVE 9342 S BURLEY AVE 9316 S MACKINAW AVE 3375 S BURLEY AVE 13464 S BUFFALO AVE 13464 S BALTIMORE AVE 8433 S BUFFALO AVE 13464 S BALTIMORE AVE 8434 S BUFFALO AVE 8434 S BUFFALO AVE 8434 S BUFFALO AVE 8436 S BURLEY AVE 9438 S BURLEY AVE 9238 S BURLEY AVE 9238 S BURLEY AVE 9238 S BURLEY AVE | Owned by City Ow | | RS-2 RS-2 RS-2 R3-2 RT-4 RT-3.5 RS-2 RS-2 RT-4 RT-3.5 RT-3.5 RT-3.5 RT-3.5 RT-4 RT-4 RT-4 RT-4 RT-4 RS-2 RS-2 RT-4 RS-2 RT-4 RS-2 RT-4 RS-2 RT-4 RS-2 RT-4 RS-2 RT-4 RS-2 RT-4 RS-2 RT-4 RS-2 RT-4 RS-2 RS-2 RT-4 RS-2 RS-2 RT-4 RS-2 RS-2 RT-4 RS-2 RS-2 RT-4 RS-2 RS-2 RT-4 RS-2 RS-2 RS-2 RT-4 RS-2 RS-2 RS-2 RS-2 RS-2 RT-4 RS-2 RS-2 RS-2 RS-2 RS-2 RS-2 RS-2 RS-2 | 10 SOUTH CHICAGO 10 SOUTH CHERING 10 SOUTH CHICAGO | Verified Verified Verified Partially Verified Unverified | 7/9/2002 - 8/16/1972 |
| 26-05-105-044-0000 26-07-161-016-00000 26-07-161-016-000000 21-31-422-035-00000 21-31-422-035-00000 26-06-225-012-00000 26-06-225-012-00000 26-06-225-012-00000 26-06-225-012-00000 26-05-109-028-00000 26-05-109-028-00000 26-05-109-032-00000 26-05-109-032-00000 26-05-103-015-00000 26-05-103-015-00000 26-05-103-015-000000 26-05-103-015-0000000000000000000000000000 | 3320 E 90TH ST 10037 S COMMERCIAL AVE 3329 E 91ST ST 2810 E 87TH ST 2818 E 87TH ST 2818 E 87TH ST 9004 S BALTIMORE AVE 9114 S BALTIMORE AVE 9114 S BALTIMORE AVE 9036 S BALTIMORE AVE 9036 S BALTIMORE AVE 9036 S BUTFALO AVE 3300 E 91ST ST 3310 E 91ST ST 3240 E 89TH ST 8835 S BUFFALO AVE 8833 S BUFFALO AVE 8837 S BUFFALO AVE 8931 S BALTIMORE AVE 8931 S BALTIMORE AVE 8939 S BRANDON AVE 8906 S BURLEY AVE 9936 S BURLEY AVE 9336 S BURLEY AVE 9362 S BURLEY AVE 9364 S BURLEY AVE 1364 S BALTIMORE AVE 8357 S BURLEY AVE 9364 S BURLEY AVE 9364 S BURLEY AVE 9364 S BURLEY AVE 9365 S BURLEY AVE 9364 S BURLEY AVE 12637 S COMMERCIAL AVE 8343 S BUFFALO AVE 13464 S BALTIMORE AVE 8403 S BURLEY AVE 9408 S BUFFALO AVE 9434 S BUFFALO AVE 9435 S BURLEY AVE 9238 S BURLEY AVE 9238 S BURLEY AVE 9360 E 93RD ST 10730 S TORRENCE AVE 9355 S BALTIMORE AVE 9355 S BALTIMORE AVE | Owned by City Ow | | RS-2 RS-2 RS-2 R3-2 RT-4 RT-3.5 RS-3 RS-2 RT-4 RT-3.5 RT-3.5 RT-3.5 RT-3.5 RT-4 RT-4 RT-4 RT-4 RT-4 RT-4 RT-4 RT-4 | 10 SOUTH CHICAGO | Verified Verified Verified Partially Verified Unverified | 7/9/2002 - 8/16/1972 |
| 26-05-105-044-0000 26-07-161-016-0000 26-07-161-016-0000 21-31-422-035-0000 21-31-422-035-0000 21-31-422-035-0000 26-06-225-017-0000 26-06-225-017-0000 26-06-225-017-0000 26-05-102-034-0000 26-05-109-028-0000 26-05-109-028-0000 26-05-109-032-0000 26-05-103-014-0000 26-05-103-014-0000 26-05-103-018-0000 26-05-103-018-0000 26-06-219-007-0000 26-06-219-007-0000 26-06-219-016-0000 26-06-220-013-0000 26-06-220-013-0000 26-06-220-013-0000 26-06-220-013-0000 26-06-220-013-0000 26-06-220-013-0000 26-05-113-037-0000 26-05-113-037-0000 26-05-106-001-0000 21-32-202-016-00000 21-32-202-016-00000 21-32-203-019-00000 21-32-205-019-00000 21-32-205-019-00000 21-32-205-019-00000 21-32-205-019-00000 21-32-205-019-00000 21-32-205-019-00000 21-31-31-31-31-31-31-31-31-31-31-31-31-31 | 3320 E 90TH ST 10037 S COMMERCIAL AVE 3329 E 91ST ST 2810 E 87TH ST 2818 E 88TH ST 2818 E 80TH AVE 2818 S BUFFALO AVE 2812 S BURLEY AVE 2812 S BURLEY AVE 2812 S BURLEY AVE 2813 S BUFFALO AVE 2814 S BUFFALO AVE 2814 S BUFFALO AVE 2814 S BUFFALO AVE 2814 S BUFFALO AVE 2818 S BUFFALO AVE 2818 S BUFFALO AVE 2818 S BUFFFALO AVE 3818 S BUFF ALO AVE 3818 S BUFFFALO AVE 3818 S BUFFFA | Owned by City Ow | | RS-2 RS-2 RS-2 RS-2 RT-4 RT-3.5 RS-3 RS-2 RS-2 RT-4 RT-3.5 RT-3.5 RT-3.5 RT-3.5 RT-4 RT-4 RT-4 RT-4 RT-4 RT-4 RT-4 RT-4 | 10 SOUTH CHICAGO | Verified Verified Verified Partially Verified Unverified | 7/9/2002 - 8/16/1972 |
| 26-05-105-044-0000 26-07-161-016-0000 26-07-161-016-00000 21-31-422-035-00000 21-31-422-035-00000 21-31-422-035-00000 26-06-225-012-00000 26-06-225-012-00000 26-05-108-025-00000 26-05-108-025-00000 26-05-109-028-00000 26-05-109-028-00000 26-05-109-028-00000 26-05-109-019-000000 26-05-103-015-00000 26-05-103-015-00000 26-05-103-015-00000 26-05-103-015-0000000000000000000000000000 | 3320 E 90TH ST 10037 S COMMERCIAL AVE 3329 E 91ST ST 2810 E 87TH ST 2810 E 87TH ST 2818 E 87TH ST 2818 E 87TH ST 9004 S BALTIMORE AVE 9114 S BALTIMORE AVE 9036 S BALTIMORE AVE 9036 S BALTIMORE AVE 9036 S BALTIMORE AVE 9036 S BUFFALO AVE 3300 E 91ST ST 3310 E 91ST ST 3240 E 89TH ST 8835 S BUFFALO AVE 8833 S BUFFALO AVE 8929 S BALTIMORE AVE 8931 S BALTIMORE AVE 8935 S BALTIMORE AVE 8935 S BALTIMORE AVE 8942 S BURLEY AVE 9365 S BURLEY AVE 9365 S BURLEY AVE 9364 S BURLEY AVE 9364 S BURLEY AVE 9364 S BURLEY AVE 9364 S BURLEY AVE 9365 S BURLEY AVE 9385 S BURLEY AVE 9365 S BALTIMORE AVE 9365 S BRALTIMORE AVE | Owned by City Ow | | RS-2 RS-2 RS-2 RS-2 RT-4 RT-3.5 RS-2 RS-2 RT-4 RT-3.5 RT-3.5 RT-3.5 RT-3.5 RT-3.5 RT-4 RT-4 RT-4 RT-4 RT-4 RS-2 RS-2 RT-4 RS-2 RT-4 RS-2 RT-4 RS-2 RT-4 RS-2 RS-2 RT-4 RS-2 RT-4 RS-2 RS-2 RT-4 RS-2 RS-2 RT-4 RS-2 RS-2 RT-4 RS-2 RS-2 RT-4 RS-2 RS-2 RT-4 RS-2 RS-2 RS-2 RT-4 RS-2 RS-2 RS-2 RS-2 RT-4 RS-2 RS-2 RS-2 RS-2 RT-4 RS-2 RS-2 RS-2 RS-2 RS-2 RS-2 RS-2 RS-2 | 10 SOUTH CHICAGO 10 SOUTH CHERING 10 SOUTH CHICAGO | Verified Verified Verified Partially Verified Unverified | 7/9/2002 - 8/16/1972 |
| 26-05-105-044-0000 26-07-161-016-00000 26-07-161-016-000000 21-31-422-035-00000 21-31-422-035-00000 21-31-422-035-00000 26-06-225-012-00000 26-06-225-012-00000 26-06-225-024-00000 26-05-108-025-00000 26-05-109-028-00000 26-05-109-028-00000 26-05-109-032-00000 26-05-103-015-00000 26-05-103-015-00000 26-05-103-015-000000 26-05-103-015-000000 26-06-219-007-000000 26-06-219-007-000000000000000000000000000000000 | 3320 E 90TH ST 10037 S COMMERCIAL AVE 3329 E 91ST ST 2810 E 87TH ST 2818 E 87TH ST 2818 E 87TH ST 2818 E 87TH ST 2818 E 87TH ST 9004 S BALTIMORE AVE 9114 S BALTIMORE AVE 9136 S BALTIMORE AVE 9036 S BALTIMORE AVE 9036 S BUFFALO AVE 9036 S BUFFALO AVE 9030 E 91ST ST 3310 E 91ST ST 3310 E 91ST ST 3240 E 99TH ST 3240 E 99TH ST 8835 S BUFFALO AVE 8837 S BUFFALO AVE 8837 S BUFFALO AVE 8837 S BUFFALO AVE 8837 S BUFFALO AVE 8939 S BALTIMORE AVE 8931 S BALTIMORE AVE 8931 S BALTIMORE AVE 8931 S BALTIMORE AVE 8939 S BRANDON AVE 8942 S BURLEY AVE 8942 S BURLEY AVE 8942 S BURLEY AVE 8942 S BURLEY AVE 8943 S BUFFALO AVE 8337 S BURFALO AVE 8343 S BUFFALO AVE 8343 S BURLEY AVE 9036 S BURLEY AVE 9038 E 93ND ST 9116 S BURLEY AVE 9038 E 93ND ST 91216 S BURLEY AVE 9038 E 93ND ST 9135 S BALTIMORE AVE 9335 S BALTIMORE AVE 9335 S BALTIMORE AVE 9355 S BALTIMORE AVE | Owned by City Ow | | RS-2 RS-2 RS-2 RS-2 RT-4 RT-3.5 RS-3 RS-2 RS-2 RT-4 RT-3.5 RT-3.5 RT-3.5 RT-4 RT-4 RT-4 RT-4 RT-4 RT-4 RT-4 RT-4 | 10 SOUTH CHICAGO | Verified Verified Verified Partially Verified Unverified | 7/9/2002 - 8/16/1972 |
| 26-05-105-044-0000 26-07-161-016-0000 26-07-161-016-00000 21-31-422-035-00000 21-31-422-035-00000 21-31-422-035-00000 26-06-225-012-00000 26-06-225-012-00000 26-05-108-025-00000 26-05-108-025-00000 26-05-109-028-00000 26-05-109-028-00000 26-05-109-028-00000 26-05-109-019-000000 26-05-103-015-00000 26-05-103-015-00000 26-05-103-015-00000 26-05-103-015-0000000000000000000000000000 | 3320 E 90TH ST 10037 S COMMERCIAL AVE 3329 E 91ST ST 2810 E 87TH ST 2810 E 87TH ST 2818 E 87TH ST 2818 E 87TH ST 9004 S BALTIMORE AVE 9114 S BALTIMORE AVE 9036 S BALTIMORE AVE 9036 S BALTIMORE AVE 9036 S BALTIMORE AVE 9036 S BUFFALO AVE 3300 E 91ST ST 3310 E 91ST ST 3240 E 89TH ST 8835 S BUFFALO AVE 8833 S BUFFALO AVE 8929 S BALTIMORE AVE 8931 S BALTIMORE AVE 8935 S BALTIMORE AVE 8935 S BALTIMORE AVE 8942 S BURLEY AVE 9365 S BURLEY AVE 9365 S BURLEY AVE 9364 S BURLEY AVE 9364 S BURLEY AVE 9364 S BURLEY AVE 9364 S BURLEY AVE 9365 S BURLEY AVE 9385 S BURLEY AVE 9365 S BALTIMORE AVE 9365 S BRALTIMORE AVE | Owned by City Ow | | RS-2 RS-2 RS-2 RS-2 RT-4 RT-3.5 RS-2 RS-2 RT-4 RT-3.5 RT-3.5 RT-3.5 RT-3.5 RT-3.5 RT-4 RT-4 RT-4 RT-4 RT-4 RS-2 RS-2 RT-4 RS-2 RT-4 RS-2 RT-4 RS-2 RT-4 RS-2 RS-2 RT-4 RS-2 RT-4 RS-2 RS-2 RT-4 RS-2 RS-2 RT-4 RS-2 RS-2 RT-4 RS-2 RS-2 RT-4 RS-2 RS-2 RT-4 RS-2 RS-2 RS-2 RT-4 RS-2 RS-2 RS-2 RT-4 RS-2 RS-2 RS-2 RS-2 RS-2 RT-4 RS-2 RS-2 RS-2 RS-2 RS-2 RS-2 RS-2 RS-2 | 10 SOUTH CHICAGO 10 SOUTH CHERING 10 SOUTH CHICAGO | Verified Verified Verified Partially Verified Unverified | 7/9/2002 - 8/16/1972 |
| 26-05-105-044-0000 26-07-161-016-0000 26-07-161-016-0000 21-31-422-035-0000 21-31-422-035-0000 21-31-422-035-0000 26-06-225-017-0000 26-06-225-017-0000 26-06-225-017-0000 26-05-102-034-0000 26-05-109-028-0000 26-05-109-028-0000 26-05-109-028-0000 26-05-103-014-0000 26-05-103-014-0000 26-05-103-014-0000 26-05-103-018-0000 26-05-103-018-0000 26-06-219-007-0000 26-06-219-007-0000 26-06-219-018-0000 26-06-219-018-0000 26-06-219-018-0000 26-06-219-018-0000 26-06-219-018-0000 26-06-219-018-0000 26-05-113-027-0000 26-05-113-037-0000 26-05-113-037-0000 26-05-113-037-0000 26-05-106-001-0000 21-32-201-019-0000 21-32-201-019-0000 21-32-205-002-0000 21-31-205-002-0000 21-31-205-002-0000 21-31-205-002-0000 21-31-205-002-0000 21-31-205-002-0000 21-31-205-002-0000 21-31-205-002-0000 21-31-205-002-0000 21-31-205-002-0000 21-31-27-038-0000 26-06-413-037-0000 26-06-419-011-0000 26-06-419-017-0000 26-06-419-007-0000 26-06-419-007-0000 26-06-419-007-0000 26-06-419-007-0000 26-06-419-007-0000 26-06-419-007-0000 26-06-419-007-0000 26-06-419-007-0000 26-06-419-007-0000 26-06-419-007-0000 26-06-419-007-0000 26-06-419-007-0000 26-06-419-007-0000 26-06-419-007-0000 26-06-419-007-0000 26-06-419-007-0000 26-06-419-007-0000 | 3320 E 90TH ST 10037 S COMMERCIAL AVE 3329 E 91ST ST 2810 E 87TH ST 2818 E 87TH ST 2818 E 87TH ST 2818 E 87TH ST 2818 E 87TH ST 9004 S BALTIMORE AVE 9114 S BALTIMORE AVE 9036 S BALTIMORE AVE 9036 S BALTIMORE AVE 9036 S BUFFALO AVE 9036 S BUFFALO AVE 90300 E 91ST ST 3310 E 91ST ST 3310 E 91ST ST 3240 E 89TH ST 8833 S BUFFALO AVE 8834 S BUFFALO AVE 8939 S BALTIMORE AVE 8939 S BALTIMORE AVE 8939 S BALTIMORE AVE 8939 S BRANDON AVE 8939 S BRANDON AVE 8942 S BURLEY AVE 9342 S BURLEY AVE 9342 S BURLEY AVE 9342 S BURLEY AVE 9343 S BUFFALO AVE 8343 S BUFFALO AVE 8343 S BUFFALO AVE 8343 S BUFFALO AVE 8343 S BUFFALO AVE 13637 S COMMERCIAL AVE 8343 S BUFFALO AVE 13645 S BALTIMORE AVE 8403 S BUFFALO AVE 13645 S BALTIMORE AVE 8403 S BUFFALO AVE 13645 S BALTIMORE AVE 9360 S BURLEY AVE 9375 S BURLEY AVE 9385 S BALTIMORE AVE 9385 S BALTIMORE AVE 9355 S BALTIMORE AVE 9355 S BALTIMORE AVE 9355 S BALTIMORE AVE | Owned by City Ow | | RS-2 RS-2 RS-2 RS-2 RT-4 RT-3.5 RS-3 RS-2 RT-4 RT-3.5 RT-3.5 RT-3.5 RT-3.5 RT-3.5 RT-4 RT-4 RT-4 RT-4 RS-2 RS-2 RT-4 RT-4 RS-2 RS-2 RT-4 RS-2 RT-4 RS-2 RT-4 RS-2 RT-4 RS-2 RT-4 RS-2 RT-4 RS-2 RT-4 RS-2 RT-4 RS-2 RT-4 RS-2 RT-4 RS-2 RT-4 RS-2 RT-4 RS-2 RT-4 RS-2 RT-4 RS-2 RT-4 RS-2 RT-4 RS-2 RT-4 RS-2 RT-4 RS-2 RT-4 RS-2 RT-4 RS-2 RT-4 RS-2 RT-4 RS-2 RT-4 RS-2 RT-4 RT-4 RT-4 RS-2 RT-4 RT-4 RS-2 RT-4 RT-4 RT-4 RT-4 RT-4 RT-4 RT-4 RT-4 | 10 SOUTH CHICAGO | Verified Verified Verified Partially Verified Unverified | 7/9/2002 - 8/16/1972 |
| 26-05-105-044-0000 26-07-161-016-0000 26-07-161-016-00000 21-31-422-035-00000 21-31-422-035-00000 21-31-422-035-00000 25-06-225-0112-00000 26-06-225-0112-00000 26-05-108-025-00000 26-05-108-025-00000 26-05-109-028-00000 26-05-109-028-00000 26-05-109-028-00000 26-05-109-0109-000000 26-05-109-0109-000000 26-05-103-0115-00000 26-05-103-0115-00000 26-05-103-0115-00000 26-06-219-007-00000 26-06-219-007-00000 26-06-219-007-00000 26-06-219-007-000000000000000000000000000000000 | 3320 E 90TH ST 10037 S COMMERCIAL AVE 3329 E 91ST ST 2810 E 87TH ST 2810 E 87TH ST 2818 E 87TH ST 2818 E 87TH ST 9004 S BALTIMORE AVE 9114 S BALTIMORE AVE 9036 S BALTIMORE AVE 9036 S BALTIMORE AVE 9036 S BALTIMORE AVE 9036 S BUFFALO AVE 3300 E 91ST ST 3310 E 91ST ST 3240 E 89TH ST 8835 S BUFFALO AVE 8833 S BUFFALO AVE 8929 S BALTIMORE AVE 8931 S BALTIMORE AVE 8931 S BALTIMORE AVE 8931 S BALTIMORE AVE 8935 S BALTIMORE AVE 8935 S BALTIMORE AVE 8936 S BURLEY AVE 9136 S BURLEY AVE 9136 S BURLEY AVE 9136 S MACKINAW AVE 8337 S BURLEY AVE 9136 S BURLEY AVE 9138 S BUFFALO AVE 8434 S BUFFALO AVE 8435 S BURLEY AVE 9238 S BURLEY AVE 9362 S BRANDON AVE 12601 S COMMERCIAL AVE 9362 S BAKER AVE 9415 S BAKER AVE 9411 S BURLEY AVE | Owned by City Ow | | RS-2 RS-2 RS-2 R3-2 R3-2 R1-4 RT-3.5 RS-2 RT-4 RT-3.5 RT-3.5 RT-3.5 RT-3.5 RT-3.5 RT-4 RT-4 RT-4 RT-4 RS-2 RS-2 RT-4 RS-2 RT-4 RS-2 RT-4 RS-2 RT-4 RS-2 RT-4 RS-2 RT-4 RS-2 RT-4 RS-2 RT-4 RS-2 RT-4 RS-2 RT-4 RS-2 RT-4 RS-2 RT-4 RS-2 RT-4 RS-2 RT-4 RS-2 RT-4 RS-2 RT-4 RS-2 RT-4 RS-2 RT-4 RS-2 RT-4 RS-2 RT-4 RS-2 RT-4 RS-2 RT-4 RS-2 RT-4 RS-2 RT-4 RS-2 RT-4 RS-2 RT-4 RS-2 RT-4 RS-2 RT-4 RS-2 RT-4 RS-2 RT-4 RS-2 RT-4 RS-2 RT-4 RT-4 RT-4 RT-4 RS-2 RT-4 RT-4 RT-4 RT-4 RT-4 RT-4 RT-4 RT-4 | 10 SOUTH CHICAGO | Verified Verified Verified Partially Verified Unverified | 7/9/2002 - 8/16/1972 |
| 26-05-105-044-0000 26-07-161-016-0000 21-31-422-035-0000 21-31-422-035-0000 21-31-422-035-0000 25-06-225-017-0000 26-06-225-017-0000 26-06-225-017-0000 26-05-108-025-0000 26-05-108-025-0000 26-05-108-025-0000 26-05-103-014-0000 26-05-103-014-0000 26-05-103-015-0000 26-05-103-015-0000 26-05-103-015-0000 26-06-219-007-0000 26-06-219-007-0000 26-06-219-016-0000 26-06-219-016-0000 26-06-220-015-0000 26-06-220-015-0000 26-06-220-015-0000 26-06-220-015-0000 26-06-220-015-0000 26-06-220-015-0000 26-05-113-010-0000 26-05-113-010-0000 21-32-205-010-0000 26-05-113-010-0000 21-32-205-015-0000 21-32-205-015-0000 21-32-205-015-0000 21-31-010-0000 21-31-010-0000 21-31-010-0000 21-31-010-0000 21-31-010-0000 21-31-010-0000 21-31-010-0000 21-31-010-0000 21-31-010-0000 21-31-010-0000 21-31-010-0000 21-31-010-0000 21-31-010-0000 21-31-010-0000 21-31-010-0000 21-31-010-0000 21-31-010-0000 21-31-010-0000 21-31-010-0000 21-31-010-0000 21-31-010-0000 21-31-010-0000 21-31-010-0000 21-31-010-0000 21-31-010-0000 21-31-010-0000 21-31-010-0000 21-31-010-0000 21-31-010-0000 21-31-010-0000 21-31-010-0000 21-31-010-0000 21-31-010-0000 21-31-010-0000 21-31-010-0000 21-31-010-0000 21-31-010-0000 21-31-010-0000 21-31-010-0000 21-31-010-0000 21-31-010-0000 21-31-010-0000 21-31-010-0000 21-31-010-0000 21-31-010-0000 | 3320 E 90TH ST 10037 S COMMERCIAL AVE 3329 E 91ST ST 2810 E 87TH ST 2818 E 87TH ST 2818 E 87TH ST 2818 E 87TH ST 2818 E 87TH ST 9004 S BALTIMORE AVE 9114 S BALTIMORE AVE 9134 S BALTIMORE AVE 9036 S BALTIMORE AVE 9036 S BUFFALO AVE 9036 S BUFFALO AVE 9030 E 91ST ST 3310 E 91ST ST 3310 E 91ST ST 3240 E 99TH ST 3240 E 99TH ST 8835 S BUFFALO AVE 8837 S BUFFALO AVE 8837 S BUFFALO AVE 8837 S BUFFALO AVE 8837 S BUFFALO AVE 8939 S BALTIMORE AVE 8931 S BALTIMORE AVE 8931 S BALTIMORE AVE 8931 S BALTIMORE AVE 8939 S BRANDON AVE 8942 S BURLEY AVE 8942 S BURLEY AVE 312 E 92ND ST 8901 S MACKINAW AVE 3312 E 92ND ST 8901 S MACKINAW AVE 3313 S BUFFALO AVE 8443 S BUFFALO AVE 8408 S BUFFALO AVE 8408 S BUFFALO AVE 8408 S BUFFALO AVE 8408 S BUFFALO AVE 8413 S BUFFALO S 9038 E 87TH ST 10730 S TORRENCE AVE 9118 S BUFFALO AVE 9118 S BUFFALO AVE 9125 S BURLEY AVE 9035 S BALTIMORE AVE 9035 S BALTIMORE AVE 9135 S SOMERICAL AVE 9135 S BUFFALO AVE 9135 S BUFFALO S 938 E STTH ST 10730 S TORRENCE AVE 9135 S BAKER AVE 9111 S BURLEY AVE | Owned by City Ow | | RS-2 RS-2 RS-2 RS-2 RT-4 RT-3.5 RS-3 RS-2 RS-2 RT-4 RT-3.5 RT-3.5 RT-3.5 RT-3.5 RT-4 RT-4 RT-4 RT-4 RT-4 RT-4 RT-4 RT-4 | 10 SOUTH CHICAGO | Verified Verified Verified Verified Verified Unverified | 7/9/2002 - 8/16/1972 |
| 26-05-105-044-0000 26-07-161-016-0000 26-07-161-016-0000 21-31-422-035-0000 21-31-422-035-0000 21-31-422-038-0000 26-06-225-017-0000 26-06-225-017-0000 26-06-225-017-0000 26-05-108-025-0000 26-05-108-025-0000 26-05-108-031-0000 26-05-103-018-0000 26-05-103-018-0000 26-05-103-018-0000 26-05-103-018-0000 26-06-219-007-0000 26-06-219-007-0000 26-06-219-018-0000 26-06-219-018-0000 26-06-219-018-0000 26-06-219-018-0000 26-06-219-018-0000 26-06-219-018-0000 26-06-219-018-0000 26-06-219-018-0000 26-06-219-018-0000 26-06-219-018-0000 26-06-219-018-0000 26-06-219-018-0000 26-06-219-018-0000 26-06-219-018-0000 26-06-219-018-0000 26-06-219-018-0000 26-06-118-007-0000 21-32-205-018-0000 21-32-205-018-0000 21-32-205-018-0000 21-31-205-018-0000 21-31-205-018-0000 21-31-31-31-31-31-30000 26-06-411-018-00000 26-06-411-018-00000 26-06-411-018-00000 26-06-411-018-00000 26-06-411-018-00000 26-06-411-018-00000 26-06-411-018-00000 26-06-411-018-00000 26-06-411-018-00000 26-06-411-018-000000 26-06-411-018-000000 26-06-411-018-0000000000000000000000000000000 | 3320 E 90TH ST 10037 S COMMERCIAL AVE 3329 E 91ST ST 2810 E 87TH ST 2818 E 87TH ST 2818 E 87TH ST 2818 E 87TH ST 2818 E 87TH ST 9004 S BALTIMORE AVE 9114 S BALTIMORE AVE 9134 S BALTIMORE AVE 9036 S BALTIMORE AVE 9036 S BUFFALO AVE 9036 S BUFFALO AVE 9030 E 91ST ST 3310 E 91ST ST 3310 E 91ST ST 3240 E 98TH ST 3240 E 98TH ST 3240 E 98TH ST 8833 S BUFFALO AVE 8939 S BALTIMORE AVE 8939 S BALTIMORE AVE 8939 S BALTIMORE AVE 8939 S BALTIMORE AVE 8939 S BURLEY AVE 8936 S BURLEY AVE 8942 S BURLEY AVE 9342 S BURLEY AVE 9342 S BURLEY AVE 12637 S COMMERCIAL AVE 8343 S BUFFALO AVE 1364 S BALTIMORE AVE 8343 S BUFFALO AVE 1364 S BALTIMORE AVE 1363 S A BUFFALO AVE 1364 S BALTIMORE AVE 1363 S BURLEY AVE 1364 S BALTIMORE AVE 1365 S BURLEY AVE 1365 S BALTIMORE AVE 1365 S BURLEY AVE 1365 S BURLEY AVE 1365 S BURLEY AVE 1365 S BALTIMORE AVE 1365 S BURLEY AVE 1365 S BURLEY AVE 1365 S BURLEY AVE 1375 S BURLEY AVE 1375 S BURLEY AVE 1385 S BURLEY AVE | Owned by City Ow | | RS-2 RS-2 RS-2 RT-4 RT-3.5 RS-3 RS-2 RS-2 RT-4 RT-3.5 RT-3.5 RT-3.5 RT-3.5 RT-4 RT-4 RT-4 RT-4 RT-4 RT-4 RT-4 RT-4 | 10 SOUTH CHICAGO | Verified Verified Verified Verified Partially Verified Unverified | 7/9/2002 - 8/16/1972 |
| 26-05-105-044-0000 26-07-161-016-00000 26-07-161-016-000000 21-31-422-035-00000 21-31-422-035-00000 21-31-422-035-00000 25-06-225-0112-00000 26-06-225-0112-00000 26-06-225-012-00000 26-05-108-0025-00000 26-05-108-0025-000000 26-05-108-0025-00000000000000000000000000000000 | 3320 E 90TH ST 10037 S COMMERCIAL AVE 3329 E 91ST ST 2810 E 87TH ST 2818 E 87TH ST 2818 E 87TH ST 9004 S BALTIMORE AVE 9114 S BALTIMORE AVE 9036 S BALTIMORE AVE 9036 S BALTIMORE AVE 9036 S BALTIMORE AVE 9036 S BUFFALO AVE 9036 S BUFFALO AVE 3300 E 91ST ST 3310 E 91ST ST 3240 E 89TH ST 8835 S BUFFALO AVE 8833 S BUFFALO AVE 8931 S BALTIMORE AVE 8931 S BALTIMORE AVE 8931 S BALTIMORE AVE 8931 S BALTIMORE AVE 8932 S BALTIMORE AVE 8935 S BALTIMORE AVE 8935 S BALTIMORE AVE 8936 S BURLEY AVE 9365 S BURLEY AVE 9365 S BURLEY AVE 9364 S BURLEY AVE 9365 S BALTIMORE AVE 9405 S BURLEY AVE 9365 S BALTIMORE AVE 9405 S BURLEY AVE 9365 S BALTIMORE AVE 9415 S BURLEY AVE 9365 S BALTIMORE AVE 9365 S BALTIMORE AVE 9365 S BURLEY AVE 9365 S BALTIMORE AVE 9375 S BURLEY AVE 9385 S BALTIMORE AVE 9385 S BALTIMORE AVE 9395 S BALTIMORE AVE 9315 S BURLEY AVE 9365 S BALTIMORE AVE 9375 S BALTIMORE AVE 9375 S BALTIMORE AVE 9315 S BALTIMORE AVE 9315 S BALTIMORE AVE 9316 S BURLEY AVE 9316 S BALTIMORE AVE 9317 S BURLEY AVE 9318 S BURLEY AVE 9318 S BURLEY AVE 9318 S BURLEY AVE | Owned by City Ow | | RS-2 RS-2 RS-2 R3-2 R3-2 R1-4 RT-3.5 RS-3 RS-2 RT-4 RT-3.5 RT-3.5 RT-3.5 RT-3.5 RT-4 RT-4 RT-4 RS-2 RS-2 RT-4 RS-2 RT-4 RS-2 RS-2 RT-4 RS-2 RT-4 RS-2 RT-4 RS-2 RT-4 RS-2 RT-4 RS-2 RT-4 RS-2 RT-4 RS-2 RT-4 RS-2 RT-4 RS-2 RT-4 RS-2 RT-4 RS-2 RT-4 RS-2 RT-4 RS-2 RT-4 RS-2 RT-4 RS-2 RT-4 RS-2 RT-4 RS-2 RT-4 RS-2 RT-4 RS-2 RT-4 RS-2 RT-4 RS-2 RT-4 RS-2 RT-4 RS-2 RT-4 RS-2 RT-4 RS-2 RT-4 RS-2 RT-4 RS-2 RT-4 RS-2 RT-4 RT-4 RS-2 RT-4 RS-2 RT-4 RS-2 RT-4 RT-4 RT-4 RT-4 RT-4 RT-4 RT-4 RT-4 | 10 SOUTH CHICAGO | Verified Verified Verified Partially Verified Unverified | 7/9/2002 - 8/16/1972 |

| 26 05 400 024 0000 | 2244 5 0467 67 | Ownered by City | DC 2 | 40 COLITU CUICACO | Harris of Card | |
|------------------------------------------------------------------------------------------------------------------------------------------------------------------------------------------------------------------------------------------------------------------------------------------------------------------------------------------------------------------------------------------------------------------------------------------------------------------------------------------------------------------------------------------------------------------------------------------------------------------------------------------------------------------------------------------------------------------------------------------------------------------------------------------------------------------------------------------------------------------------------------------------------------------------------------------------------------------------------------------------------------------------------------------------------------------------------------------------------------------------------------------------------------------------------------------------------------------------------------------------------------------------------------------------------------------------------------------------------------------------------------------------------------------------------------------------------------------------------------------------------------------------------------------------------------------------------------------------------------------------------------------------------------------------------------------------------------------------------------------------------------------------------------------------------------------------------------------|------------------------------------------------------------------------------------------------------------------------------------------------------------------------------------------------------------------------------------------------------------------------------------------------------------------------------------------------------------------------------------------------------------------------------------------------------------------------------------------------------------------------------------------------------------------------------------------------------------------------------------------------------------------------------------------------------------------------------------------------------------------------------------------------------------------------------------------------------------------------------------------------------------------------------------------------------------------------------------------------------------------------------------------------------------------------------------------------------------------------------------------------|--------------------------------------------------------------------------------------------------------------------------------------------------------------------------------------------------------------------------------------------------------------------------------------------------------------------------------------------------------------------------------------------------------------------------------------------------------------------------------------------------------------------------------------------------------------------------------------------------------------------------------------------------------------------------------------------------------------------------------------------------------------------------------------------------------------------------------------------------------------------------------------------------------------------------------------------------------------------------------------------------------------------------------------------------------------------------------------------------------------------------------------------------------------------------------------------------------------------------------------------------------------------------------------------------------------------------------------------------------------------------------------------------------------------------------------------------------------------------------------------------------------------------------------------------------------------------------------------------------------------------------------------------------------------------------------------------------------------------------------------------------------------------------------------------------------------------------------------------------------------------------------------------------------------------------------------------------------------------------------------------------------------------------------------------------------------------------------------------------------------------------|-----------------------------------------------------------------------------------------------------------------------------------------------------------------------------------------------------------------------------------------------------------------------------------------------------------------------------------------------------------------------------------------------------------------------------------------------------------------------------------------------------------------------------------------------------------------------------------------------------------------------------------------------------------------------------------------------------------------------------------------------------------------------------------------------------------------------------------------------------------------------------------------------------------------------------------------------------------------------------------------------------------------------------------------------------------------------------------------------------------------------------------------------------------------------------------------------------------------------------------------------------------------------------------------------------------------------------------------------------------------------------------------------------------------------------------------------------------------------------------------------------------------------------------------------------------------------------------------------------------------------------------------------------------------------------------------------------------------------------------------------------------------------------------------------------------------------------------------------------------------------------------------------------------------------------------------------------------------------------------------------------------------------------------------------------------------------------------------------------------------------------------------------------------------------------------------------------------------------------------------------------------------------------------------------------------------------------------------------------------------------------------------------------------------------------------------------------------------------------------------------------------------------------------------------------------------------------------------------------------------------------------------------------------------------------------------------------------------------------------------------------------------------------------------------------------------------------------------------------------------------------------------------------------------------------------------------------------------------------------------------------------------------------------------------------|--------------------------------------------------------------------------------------------------------------------------------------------------------------------------------------------------------------------------------------------------------------------------------------------------------------------------------------------------------------------------------------------------------------------------------------------------------------------------------------------------------------------------------------------------------------------------------------------------------------------------------------------------------------------------------------------------------------------------------------------------------------------------------------------------------------------------------------------------------------------------------------------------------------------------------------------------------------------------------------------------------------------------------------------------------------------------------------------------------------------------------------------------------------------------------------------------------------------------------------------------------------------------------------------------------------------------------------------------------------------------------------------------------------------------------------------------------------------------------------------------------------------------------------------------------------------------------------------------------------------------------------------------------------------------------------------------------------------------------------------------------------------------------------------------------------------------------------------------------------------------------------------------------------------------------------------------------------------------------------------------------------------------------------------------------------------------------------------------------------------------------|-----------------------------------------------------------------------------------------------------------------------------------------------------------------------------------------------------------------------------------------------------------------------------------------------------------------------------------------------------------------------------------------------------------------------------------------------------------------------------------------------------------------------------------------------------------------------------------------------------------------------------------------------------------------------------------------------------------------------------------------------------------------------------------------------------------------------------------------------------------------------------------------------|---------------------------------------|
| 26-05-109-034-0000 26-05-105-006-0000 | 3314 E 91ST ST 8915 S BUFFALO AVE | Owned by City - Owned by City - | RS-2 RT-3.5 | 10 SOUTH CHICAGO 10 SOUTH CHICAGO | Unverified Unverified | |
| 26-05-105-000-0000 | 8945 S BUFFALO AVE | Owned by City - Owned by City - | RT-3.5 | 10 SOUTH CHICAGO | Unverified | |
| 26-06-219-003-0000 | 8919 S BALTIMORE AVE | Owned by City - | RT-4 | 10 SOUTH CHICAGO | Unverified | _ |
| 26-06-219-014-0000 | 8947 S BALTIMORE AVE | Owned by City - | RT-4 | 10 SOUTH CHICAGO | Unverified | |
| 26-05-113-022-0000 | 9116 S MACKINAW AVE | Owned by City - | RS-2 | 10 SOUTH CHICAGO | Unverified | - |
| 26-05-113-033-0000 | 3304 E 92ND ST | Owned by City - | RM-5 | 10 SOUTH CHICAGO | Unverified | - |
| 26-05-113-040-0000 | 3316 E 92ND ST | Owned by City - | RM-5 | 10 SOUTH CHICAGO | Unverified | - |
| 26-06-216-032-0000 | 8932 S COMMERCIAL AVE | Owned by City - | B1-2 | 10 SOUTH CHICAGO | Unverified | - |
| 26-06-218-022-0000 26-06-403-019-0000 | 8904 S BALTIMORE AVE 9116 S HOUSTON AVE | Owned by City - | RT-4 B3-2 | 10 SOUTH CHICAGO 10 SOUTH CHICAGO | Unverified Unverified | - |
| 26-06-405-014-0000 | 3104 E 92ND ST | Owned by City - Owned by City - | C1-2 | 10 SOUTH CHICAGO | Unverified | |
| 21-32-205-018-0000 | 8447 S BURLEY AVE | Owned by City - | RT-4 | 10 SOUTH CHICAGO | Unverified | |
| 21-32-207-021-0000 | 8453 S MACKINAW AVE | Owned by City - | RT-4 | 10 SOUTH CHICAGO | Unverified | _ |
| 26-06-413-016-0000 | 9229 S BRANDON AVE | Owned by City - | RS-2 | 10 SOUTH CHICAGO | Unverified | - |
| 26-31-409-023-0000 | 13519 S BRANDON AVE | Owned by City - | B3-1 | 10 HEGEWISCH | Unverified | - |
| 21-31-410-042-0000 | 8458 S ESCANABA AVE | Owned by City - | RS-3 | 10 SOUTH CHICAGO | Verified | 6/13/2005 - |
| 21-31-408-039-0000 | 8411 S BAKER AVE | Owned by City - | RT-4A | 10 SOUTH CHICAGO | Unverified | - |
| 21-31-422-041-0000 | 2824 E 87TH ST | Owned by City - | B3-2 | 10 SOUTH CHICAGO | Unverified | - |
| 26-06-220-044-0000 | 8956 S BURLEY AVE | Owned by City - | RS-2 | 10 SOUTH CHICAGO | Unverified | - |
| 26-05-110-033-0000 26-05-101-034-0000 | 3344 E 91ST ST | Owned by City - Owned by City - | RS-2 RS-2 | 10 SOUTH CHICAGO 10 SOUTH CHICAGO | Unverified Unverified | - |
| 26-05-102-024-0000 | 3300 E 88TH ST 8802 S BUFFALO AVE | Owned by City - | RT-3.5 | 10 SOUTH CHICAGO | Unverified | |
| 26-06-202-002-0000 | 8705 S EXCHANGE AVE | Owned by City - | B3-2 | 10 SOUTH CHICAGO | Unverified | - |
| 26-05-102-035-0000 | 8830 S BUFFALO AVE | Owned by City - | RT-3.5 | 10 SOUTH CHICAGO | Unverified | _ |
| 26-05-109-030-0000 | 3306 E 91ST ST | Owned by City - | RS-2 | 10 SOUTH CHICAGO | Unverified | |
| 26-05-103-021-0000 | 8851 S BUFFALO AVE | Owned by City - | RT-3.5 | 10 SOUTH CHICAGO | Unverified | |
| 26-06-219-006-0000 | 8925 S BALTIMORE AVE | Owned by City - | RT-4 | 10 SOUTH CHICAGO | Unverified | - |
| 26-06-219-015-0000 | 8951 S BALTIMORE AVE | Owned by City - | RT-4 | 10 SOUTH CHICAGO | Unverified | - |
| 26-06-219-017-0000 | 8959 S BALTIMORE AVE | Owned by City - | RT-4 | 10 SOUTH CHICAGO | Unverified | - |
| 26-06-220-018-0000 | 8945 S BRANDON AVE | Owned by City - | RT-4 | 10 SOUTH CHICAGO | Unverified | - |
| 26-06-220-030-0000 | 8924 S BURLEY AVE | Owned by City - | RS-2 | 10 SOUTH CHICAGO | Unverified | - |
| 26-05-113-036-0000 | 3310 E 92ND ST | Owned by City - | RM-5 | 10 SOUTH CHICAGO | Unverified | - |
| 26-05-114-006-0000 | 9109 S MACKINAW AVE | Owned by City - Owned by City - | RS-2 | 10 SOUTH CHICAGO 10 SOUTH CHICAGO | Unverified Unverified | - |
| 26-05-105-045-0000 26-06-218-031-0000 | 3322 E 90TH ST 8924 S BALTIMORE AVE | Owned by City - Owned by City - | RS-2 RT-4 | 10 SOUTH CHICAGO | Unverified | - |
| 26-05-100-012-0000 | 8735 S BURLEY AVE | Owned by City - | RT-4 | 10 SOUTH CHICAGO | Unverified | |
| 26-18-207-030-0000 | 10714 S GREEN BAY AVE | Owned by City - | RS-2 | 10 EAST SIDE | Unverified | _ |
| 26-18-216-002-0000 | 10903 S BUFFALO AVE | Owned by City - | RS-2 | 10 EAST SIDE | Unverified | _ |
| 21-32-202-007-0000 | 8319 S BUFFALO AVE | Owned by City - | RT-4 | 10 SOUTH CHICAGO | Unverified | _ |
| 21-32-204-037-0000 | 8434 S BURLEY AVE | Owned by City - | RT-4 | 10 SOUTH CHICAGO | Unverified | |
| 21-32-204-040-0000 | 8440 S BURLEY AVE | Owned by City - | RT-4 | 10 SOUTH CHICAGO | Unverified | - |
| 26-31-210-002-0000 | 13105 S BRANDON AVE | Owned by City - | RS-3 | 10 HEGEWISCH | Unverified | - |
| 26-06-227-027-0000 | 9028 S BURLEY AVE | Owned by City - | RS-2 | 10 SOUTH CHICAGO | Unverified | - |
| 21-32-205-015-0000 | 8439 S BURLEY AVE | Owned by City - | RT-4 | 10 SOUTH CHICAGO | Unverified | - |
| 26-06-412-030-0000 | 3134 E 93RD ST | Owned by City - | M1-2 | 10 SOUTH CHICAGO | Unverified | - |
| 26-08-121-031-0000 | 10120 S EWING AVE | Owned by City - | B3-1 | 10 EAST SIDE | Unverified | - |
| 21-31-428-003-0000 | 8607 S BALTIMORE AVE | Owned by City - | RS-3 | 10 SOUTH CHICAGO | Unverified | - |
| 21-31-428-004-0000 | 8609 S BALTIMORE AVE | Owned by City - | RS-3 | 10 SOUTH CHICAGO | Unverified | - |
| | OF 27 C ECCANIADA AVE | Ourned by City | DC 2 | | Monified | 12/12/2016 |
| 21-31-418-014-0000 | 8537 S ESCANABA AVE 9812 S EWING AVE | Owned by City - | RS-3 POS-2 | 10 SOUTH CHICAGO | Verified Unverified | 12/13/2016 - |
| 26-08-102-028-0000 | 9812 S EWING AVE | Owned by City - | POS-2 | 10 SOUTH CHICAGO 10 EAST SIDE | Unverified | - |
| 26-08-102-028-0000 26-06-419-028-0000 | 9812 S EWING AVE 9370 S BRANDON AVE | Owned by City - Owned by City - | POS-2 RS-2 | 10 SOUTH CHICAGO 10 EAST SIDE 10 SOUTH CHICAGO | Unverified Partially Verified | 9/20/1969 - |
| 26-08-102-028-0000 26-06-419-028-0000 26-30-306-029-0000 | 9812 S EWING AVE 9370 S BRANDON AVE 12609 S EXCHANGE AVE | Owned by City - Owned by City - Owned by City - | POS-2 RS-2 RS-2 | 10 SOUTH CHICAGO 10 EAST SIDE 10 SOUTH CHICAGO 10 SOUTH DEERING | Unverified Partially Verified Verified | - |
| 26-08-102-028-0000 26-06-419-028-0000 | 9812 S EWING AVE 9370 S BRANDON AVE | Owned by City - Owned by City - Owned by City - | POS-2 RS-2 | 10 SOUTH CHICAGO 10 EAST SIDE 10 SOUTH CHICAGO | Unverified Partially Verified | 9/20/1969 - 11/30/1999 - |
| 26-08-102-028-0000 26-06-419-028-0000 26-30-306-029-0000 26-05-101-042-0000 | 9812 S EWING AVE 9370 S BRANDON AVE 12609 S EXCHANGE AVE 3320 E 88TH ST | Owned by City - Owned by City - Owned by City - Owned by City - | POS-2 RS-2 RS-2 RS-2 | 10 SOUTH CHICAGO 10 EAST SIDE 10 SOUTH CHICAGO 10 SOUTH DEERING 10 SOUTH CHICAGO | Unverified Partially Verified Verified Partially Verified | 9/20/1969 - 11/30/1999 - |
| 26-08-102-028-0000 26-06-419-028-0000 26-30-306-029-0000 26-05-101-042-0000 21-31-422-037-0000 | 9812 S EWING AVE 9370 S BRANDON AVE 12609 S EXCHANGE AVE 3320 E 88TH ST 2814 E 87TH ST | Owned by City - | POS-2 RS-2 RS-2 RS-2 B3-2 | 10 SOUTH CHICAGO 10 EAST SIDE 10 SOUTH CHICAGO 10 SOUTH DEERING 10 SOUTH CHICAGO 10 SOUTH CHICAGO | Unverified Partially Verified Verified Partially Verified Unverified | 9/20/1969 - 11/30/1999 - |
| 26-08-102-028-0000 26-06-419-028-0000 26-30-306-029-0000 26-05-101-042-0000 21-31-422-037-0000 21-31-422-039-0000 26-31-403-013-0000 26-05-310-018-0000 | 9812 S EWING AVE 9370 S BRANDON AVE 12609 S EXCHANGE AVE 3320 E 887H ST 2814 E 87TH ST 2820 E 87TH ST 13435 S BRANDON AVE 9547 S EWING AVE | Owned by City - | POS-2 RS-2 RS-2 RS-2 B3-2 B3-2 RT-4 C1-2 | 10 SOUTH CHICAGO 10 EAST SIDE 10 SOUTH CHICAGO 10 SOUTH DEERING 10 SOUTH CHICAGO 10 SOUTH CHICAGO 10 SOUTH CHICAGO 10 HOEGEWISCH 10 EAST SIDE | Unverified Partially Verified Verified Partially Verified Unverified Unverified Verified Unverified | 9/20/1969 - 11/30/1999 - - |
| 26-08-102-028-0000 26-06-419-028-0000 26-30-306-029-0000 26-05-101-042-0000 21-31-422-037-0000 21-31-422-039-0000 26-31-403-013-0000 26-05-310-018-0000 26-05-108-012-0000 | 9812 S EWING AVE 12609 S EXCHANGE AVE 1320 E 88TH ST 2814 E 87TH ST 2820 E 87TH ST 13435 S BRANDON AVE 9547 S EWING AVE | Owned by City | POS-2 RS-2 RS-2 RS-2 B3-2 B3-2 RT-4 C1-2 RS-3 | 10 SOUTH CHICAGO 10 EAST SIDE 10 SOUTH CHICAGO 10 HEGEWISCH 10 EAST SIDE 10 SOUTH CHICAGO | Unverified Partially Verified Verified Partially Verified Unverified Unverified Unverified Unverified | 9/20/1969 - 11/30/1999 - - |
| 26-08-102-028-0000 26-06-419-028-0000 26-03-036-029-0000 26-05-101-042-0000 21-31-422-037-0000 21-31-422-039-0000 26-31-403-013-0000 26-05-310-018-0000 26-05-108-012-0000 26-05-110-008-0000 | 9812 S EWING AVE 9370 S BRANDON AVE 12609 S EXCHANGE AVE 3320 E 88TH ST 2814 E 87TH ST 12820 E 87TH ST 13435 S BRANDON AVE 9547 S EWING AVE 9027 S BURLEY AVE | Owned by City | POS-2 RS-2 RS-2 RS-2 B3-2 B3-2 RT-4 C1-2 RS-3 RS-2 | 10 SOUTH CHICAGO 10 EAST SIDE 10 SOUTH CHICAGO 10 HEGEWISCH 10 EAST SIDE 10 SOUTH CHICAGO 10 SOUTH CHICAGO | Unverified Partially Verified Verified Partially Verified Unverified Unverified Verified Unverified Unverified Unverified Unverified Unverified | 9/20/1969 - 11/30/1999 - - |
| 26-08-102-028-0000 26-06-419-028-0000 26-03-03-06-029-0000 26-05-101-042-0000 21-31-422-037-0000 21-31-422-039-0000 26-31-403-013-0000 26-05-310-018-0000 26-05-108-012-0000 26-05-108-012-0000 26-05-101-035-0000 | 9812 S EWING AVE 9370 S BRANDON AVE 12609 S EXCHANGE AVE 3320 E 88TH ST 2814 E 87TH ST 2820 E 87TH ST 13435 S BRANDON AVE 9547 S EWING AVE 9027 S BURLEY AVE 3025 S MACKINAW AVE 3304 E 88TH ST | Owned by City | POS-2 RS-2 RS-2 RS-2 B3-2 B3-2 RT-4 C1-2 RS-3 RS-2 RS-2 | 10 SOUTH CHICAGO 10 FAST SIDE 10 SOUTH CHICAGO 10 SOUTH DEERING 10 SOUTH CHICAGO 10 SOUTH CHICAGO 10 SOUTH CHICAGO 10 SOUTH CHICAGO 10 HEGEWISCH 10 EAST SIDE 10 SOUTH CHICAGO 10 SOUTH CHICAGO 10 SOUTH CHICAGO | Unverified Partially Verified Verified Partially Verified Unverified Unverified Unverified Unverified Unverified Unverified Unverified Unverified Unverified | 9/20/1969 - 11/30/1999 - - |
| 26-08-102-028-0000 26-06-419-028-0000 26-03-306-029-0000 26-05-101-042-0000 21-31-422-037-0000 21-31-422-039-0000 26-31-403-013-0000 26-05-310-018-0000 26-05-110-008-0000 26-05-101-035-0000 26-05-101-035-0000 26-05-101-035-0000 | 9812 S EWING AVE 9370 S BRANDON AVE 12609 S EXCHANGE AVE 3320 E 88TH ST 2814 E 87TH ST 2820 E 87TH ST 13435 S BRANDON AVE 9547 S EWING AVE 9027 S BURLEY AVE 9025 S MACKINAW AVE 3304 E 88TH ST 8845 S BURLEY AVE | Owned by City | POS-2 RS-2 RS-2 RS-2 B3-2 B3-2 RT-4 C1-2 RS-3 RS-2 RS-2 RT-4 | 10 SOUTH CHICAGO 10 EAST SIDE 10 SOUTH CHICAGO 10 HEGEWISCH 10 EAST SIDE 10 SOUTH CHICAGO | Unverified Partially Verified Verified Partially Verified Unverified | 9/20/1969 - 11/30/1999 - - |
| 26-08-102-028-0000 26-06-419-028-0000 26-03-036-029-0000 26-05-101-042-0000 21-31-422-037-0000 21-31-422-039-0000 26-03-1403-013-0000 26-05-310-018-0000 26-05-101-008-0000 26-05-101-035-0000 26-05-102-018-0000 26-05-102-018-0000 | 9812 S EWING AVE 9370 S BRANDON AVE 12609 S EXCHANGE AVE 3320 E 88TH ST 2814 E 87TH ST 12815 S BRANDON AVE 9547 S EWING AVE 9027 S BURLEY AVE 9025 S MACKINAW AVE 3304 E 88TH ST 8845 S BURLEY AVE 8800 S BUFFALO AVE | Owned by City | POS-2 RS-2 RS-2 RS-2 B3-2 B3-2 RT-4 C1-2 RS-3 RS-2 RS-2 RT-4 RT-3.5 | 10 SOUTH CHICAGO 10 EAST SIDE 10 SOUTH CHICAGO 10 HEGEWISCH 10 EAST SIDE 10 SOUTH CHICAGO | Unverified Partially Verified Verified Partially Verified Unverified | 9/20/1969 - 11/30/1999 - - |
| 26-08-102-028-0000 26-06-419-028-0000 26-03-036-029-0000 26-05-101-042-0000 21-31-422-037-0000 21-31-422-039-0000 26-03-101-018-0000 26-05-310-018-0000 26-05-108-012-0000 26-05-101-008-0000 26-05-101-008-0000 26-05-102-018-0000 26-05-102-018-0000 26-05-102-018-0000 26-05-102-018-0000 | 9812 S EWING AVE 9370 S BRANDON AVE 12609 S EXCHANGE AVE 3320 E 88TH ST 2814 E 87TH ST 2820 E 87TH ST 13435 S BRANDON AVE 9547 S EWING AVE 9027 S BURLEY AVE 3304 E 88TH ST 8845 S BURLEY AVE 8805 S BUFFALO AVE | Owned by City | POS-2 RS-2 RS-2 RS-2 B3-2 B3-2 RT-4 C1-2 RS-3 RS-2 RS-2 RT-4 RT-4,5 RT-3.5 | 10 SOUTH CHICAGO 10 EAST SIDE 10 SOUTH CHICAGO 10 SOUTH DEERING 10 SOUTH CHICAGO 10 SOUTH CHICAGO 10 SOUTH CHICAGO 10 SOUTH CHICAGO 10 HEGEWISCH 10 EAST SIDE 10 SOUTH CHICAGO | Unverified Partially Verified Verified Partially Verified Unverified | 9/20/1969 - 11/30/1999 - - |
| 26-08-102-028-0000 26-06-419-028-0000 26-03-036-029-0000 26-05-101-042-0000 21-31-422-037-0000 21-31-422-039-0000 26-03-1403-013-0000 26-05-310-018-0000 26-05-101-008-0000 26-05-101-035-0000 26-05-102-018-0000 26-05-102-018-0000 | 9812 S EWING AVE 9370 S BRANDON AVE 12609 S EXCHANGE AVE 3320 E 88TH ST 2814 E 87TH ST 12815 S BRANDON AVE 9547 S EWING AVE 9027 S BURLEY AVE 9025 S MACKINAW AVE 3304 E 88TH ST 8845 S BURLEY AVE 8800 S BUFFALO AVE | Owned by City | POS-2 RS-2 RS-2 RS-2 B3-2 B3-2 RT-4 C1-2 RS-3 RS-2 RS-2 RT-4 RT-3.5 | 10 SOUTH CHICAGO 10 EAST SIDE 10 SOUTH CHICAGO 10 HEGEWISCH 10 EAST SIDE 10 SOUTH CHICAGO | Unverified Partially Verified Verified Partially Verified Unverified | 9/20/1969 - 11/30/1999 - - |
| 26-08-102-028-0000 26-06-419-028-0000 26-03-306-029-0000 26-05-101-042-0000 21-31-422-037-0000 21-31-422-039-0000 26-05-310-018-0000 26-05-108-012-0000 26-05-101-008-0000 26-05-101-008-0000 26-05-102-018-0000 26-05-102-018-0000 26-05-102-018-0000 26-05-102-033-0000 26-05-102-033-0000 | 9812 S EWING AVE 9370 S BRANDON AVE 12609 S EXCHANGE AVE 3320 E 88TH ST 2814 E 87TH ST 2814 E 87TH ST 13435 S BRANDON AVE 9547 S EWING AVE 9027 S BURLEY AVE 9025 S MACKINAW AVE 3304 E 88TH ST 8845 S BURLEY AVE 8800 S BUFFALO AVE 8824 S BUFFALO AVE 8838 S BUFFALO AVE | Owned by City | POS-2 RS-2 RS-2 RS-2 B3-2 B3-2 RT-4 C1-2 RS-3 RS-2 RS-2 RT-4 RT-3.5 RT-3.5 | 10 SOUTH CHICAGO 10 EAST SIDE 10 SOUTH CHICAGO 10 HEGEWISCH 10 EAST SIDE 10 SOUTH CHICAGO | Unverified Partially Verified Verified Partially Verified Unverified | 9/20/1969 - 11/30/1999 - - |
| 26-08-102-028-0000 26-06-419-028-0000 26-03-036-029-0000 26-05-101-042-0000 21-31-422-037-0000 21-31-422-039-0000 26-05-310-018-0000 26-05-310-018-0000 26-05-101-035-0000 26-05-101-035-0000 26-05-102-033-0000 26-05-102-033-0000 26-05-102-038-0000 26-05-1038-0000 26-05-1038-0000 | 9812 S EWING AVE 9370 S BRANDON AVE 12609 S EXCHANGE AVE 3320 E 88TH ST 2814 E 87TH ST 12814 E 87TH ST 13435 S BRANDON AVE 9547 S EWING AVE 9027 S BURLEY AVE 9025 S MACKINAW AVE 3304 E 88TH ST 8845 S BURLEY AVE 8800 S BUFFALO AVE 8824 S BUFFALO AVE 8838 S BUFFALO AVE | Owned by City | POS-2 RS-2 RS-2 RS-2 B3-2 B3-2 RT-4 C1-2 RS-3 RS-2 RS-2 RT-4 RT-3.5 RT-3.5 RT-3.5 | 10 SOUTH CHICAGO 10 EAST SIDE 10 SOUTH CHICAGO 10 HEGEWISCH 10 EAST SIDE 10 SOUTH CHICAGO | Unverified Partially Verified Verified Partially Verified Unverified | 9/20/1969 - 11/30/1999 - - |
| 26-08-102-028-0000 26-06-419-028-0000 26-03-036-029-0000 26-05-101-042-0000 21-31-422-037-0000 21-31-422-039-0000 26-05-310-018-0000 26-05-310-018-0000 26-05-101-035-0000 26-05-101-035-0000 26-05-102-033-0000 26-05-102-033-0000 26-05-103-031-0000 26-05-103-031-0000 26-05-103-031-0000 26-05-103-038-0000 26-05-103-038-0000 26-05-103-038-0000 26-05-103-05-013-0000 26-05-103-05-010-0000 | 9812 S EWING AVE 9370 S BRANDON AVE 12609 S EXCHANGE AVE 3320 E 88TH ST 2814 E 87TH ST 13435 S BRANDON AVE 9547 S EWING AVE 9027 S BURLEY AVE 9025 S MACKINAW AVE 3304 E 88TH ST 8845 S BURLEY AVE 8800 S BUFFALO AVE 8824 S BUFFALO AVE 8834 S BUFFALO AVE 8841 S BUFFALO AVE 8841 S BUFFALO AVE 8851 S BUFFALO AVE 8851 S BUFFALO AVE 8851 S BUFFALO AVE 8851 S BUFFALO AVE | Owned by City | POS-2 RS-2 RS-2 RS-2 B3-2 RT-4 C1-2 RS-3 RS-2 RT-4 RT-3.5 RT-3.5 RT-3.5 RT-3.5 RT-3.5 RT-3.5 RT-3.5 | 10 SOUTH CHICAGO 10 EAST SIDE 10 SOUTH CHICAGO 10 SOUTH DEERING 10 SOUTH CHICAGO | Unverified Partially Verified Verified Partially Verified Unverified | 9/20/1969 - 11/30/1999 - - |
| 26-08-102-028-0000 26-06-149-028-0000 26-05-101-042-0000 21-31-422-037-0000 21-31-422-039-0000 26-31-403-013-0000 26-05-310-018-0000 26-05-310-018-0000 26-05-101-008-0000 26-05-102-018-0000 26-05-102-018-0000 26-05-102-018-0000 26-05-102-018-0000 26-05-102-018-0000 26-05-103-017-0000 26-05-103-017-0000 26-05-103-017-0000 26-05-103-017-0000 26-05-103-017-0000 26-05-105-001-00000 26-05-105-001-00000 26-05-105-001-00000 | 9812 S EWING AVE 9370 S BRANDON AVE 12609 S EXCHANGE AVE 3320 E 88TH ST 2814 E 87TH ST 2820 E 87TH ST 13435 S BRANDON AVE 9547 S EWING AVE 9027 S BURLEY AVE 9025 S MACKINAW AVE 3304 E 88TH ST 8845 S BURLEY AVE 8800 S BUFFALO AVE 8838 S BUFFALO AVE 8838 S BUFFALO AVE 8841 S BUFFALO AVE 8841 S BUFFALO AVE 8845 S BUFFALO AVE 8855 S BUFFALO AVE 8855 S BUFFALO AVE 8855 S BUFFALO AVE | Owned by City | POS-2 RS-2 RS-2 RS-2 B3-2 RT-4 C1-2 RS-3 RS-2 RS-2 RT-4 RT-3.5 RT-3.5 RT-3.5 RT-3.5 RT-3.5 | 10 SOUTH CHICAGO 10 EAST SIDE 10 SOUTH CHICAGO 10 SOUTH DEERING 10 SOUTH CHICAGO | Unverified Partially Verified Verified Partially Verified Unverified | 9/20/1969 - 11/30/1999 - - |
| 26-08-102-028-0000 26-06-419-028-0000 26-03-306-029-0000 26-05-101-042-0000 21-31-422-037-0000 21-31-422-037-0000 21-31-422-037-0000 26-05-310-018-0000 26-05-108-012-0000 26-05-101-008-0000 26-05-101-0035-0000 26-05-102-018-0000 26-05-102-018-0000 26-05-102-038-0000 26-05-102-038-0000 26-05-103-007-0000 26-05-103-027-0000 26-05-103-027-0000 26-05-103-027-0000 26-05-103-027-0000 26-05-103-027-0000 26-05-103-027-0000 26-05-103-027-0000 26-05-103-027-0000 26-06-219-010-0000 | 9812 S EWING AVE 9370 S BRANDON AVE 13609 S EXCHANGE AVE 3320 E 88TH ST 2814 E 87TH ST 13435 S BRANDON AVE 9547 S EWING AVE 9027 S BURLEY AVE 9025 S MACKINAW AVE 3304 E 88TH ST 8840 S BURLEY AVE 8800 S BUFFALO AVE 8830 S BUFFALO AVE 8838 S BUFFALO AVE 8838 S BUFFALO AVE 8841 S BUFFALO AVE 8851 S BUFFALO AVE | Owned by City | POS-2 RS-2 RS-2 RS-2 B3-2 RT-4 C1-2 RS-3 RS-2 RS-2 RT-4 RT-3.5 RT-3.5 RT-3.5 RT-3.5 RT-3.5 RT-3.5 | 10 SOUTH CHICAGO 10 EAST SIDE 10 SOUTH CHICAGO | Unverified Partially Verified Verified Partially Verified Unverified | 9/20/1969 - 11/30/1999 - - |
| 26-08-102-028-0000 26-06-419-028-0000 26-03-30-602-029-0000 26-05-101-042-0000 21-31-422-037-0000 21-31-422-039-0000 26-05-310-018-0000 26-05-310-018-0000 26-05-101-038-0000 26-05-101-038-0000 26-05-102-038-0000 26-05-102-038-0000 26-05-102-038-0000 26-05-103-038-0000 26-05-103-038-0000 26-05-103-038-0000 26-05-103-038-0000 26-05-103-038-0000 26-05-103-038-0000 26-05-103-038-0000 26-05-103-038-0000 26-05-103-038-0000 26-05-103-038-0000 26-05-103-038-0000 26-05-103-038-0000 26-05-103-038-0000 26-05-103-038-0000 26-05-103-038-0000 26-05-103-038-0000 26-05-103-038-0000 | 9812 S EWING AVE 9370 S BRANDON AVE 12609 S EXCHANGE AVE 3320 E 88TH ST 2814 E 87TH ST 13435 S BRANDON AVE 9547 S EWING AVE 9027 S BURLEY AVE 9025 S MACKINAW AVE 3304 E 88TH ST 8845 S BURLEY AVE 8800 S BUFFALO AVE 8824 S BUFFALO AVE 8824 S BUFFALO AVE 8836 S BUFFALO AVE 8831 S BUFFALO AVE 8831 S BUFFALO AVE 8841 S BUFFALO AVE 8841 S BUFFALO AVE 8851 S BUFFALO AVE 8891 S BUFFALO AVE 8991 S BUFFALO AVE 8993 S BUTEY AVE 89930 S BURLEY AVE | Owned by City | POS-2 RS-2 RS-2 RS-2 B3-2 RT-4 C1-2 RS-3 RS-2 RT-4 RT-3.5 RT-3.5 RT-3.5 RT-3.5 RT-3.5 RT-3.5 RT-3.5 RT-3.5 RT-3.5 RT-3.5 | 10 SOUTH CHICAGO 10 FAST SIDE 10 SOUTH CHICAGO 10 FAST SIDE 10 SOUTH CHICAGO | Unverified Partially Verified Verified Partially Verified Unverified | 9/20/1969 - 11/30/1999 - - |
| 26-08-102-028-0000 26-05-101-042-0000 26-05-101-042-0000 21-31-422-037-0000 21-31-422-039-0000 26-31-403-013-0000 26-05-310-018-0000 26-05-310-018-0000 26-05-101-008-0000 26-05-102-013-0000 26-05-102-013-0000 26-05-102-013-0000 26-05-102-013-0000 26-05-103-017-0000 26-05-103-017-0000 26-05-103-017-0000 26-05-103-017-0000 26-05-103-017-0000 26-05-103-017-0000 26-05-103-017-0000 26-05-103-017-0000 26-05-103-017-0000 26-05-103-017-0000 26-05-103-017-0000 26-05-103-017-0000 26-05-113-017-0000 26-05-113-017-0000 | 9812 S EWING AVE 9370 S BRANDON AVE 12609 S EXCHANGE AVE 3320 E 88TH ST 2814 E 87TH ST 12814 E 87TH ST 13435 S BRANDON AVE 9547 S EWING AVE 9027 S BURLEY AVE 9027 S BURLEY AVE 8002 S MACKINAW AVE 3304 E 88TH ST 8845 S BURLEY AVE 8800 S BUFFALO AVE 8838 S BUFFALO AVE 8838 S BUFFALO AVE 8838 S BUFFALO AVE 88415 S BUFFALO AVE 8855 S BUFFALO AVE 8901 S BUFFALO AVE 8901 S BUFFALO AVE 8935 S BALTIMORE AVE 8935 S BALTIMORE AVE 8936 S BALTIMORE AVE | Owned by City | POS-2 RS-2 RS-2 RS-2 B3-2 RT-4 C1-2 RS-3 RS-2 RS-2 RT-4 RT-3.5 RT-3.5 RT-3.5 RT-3.5 RT-3.5 RT-3.5 RT-3.5 RT-3.5 RT-3.5 RT-3.5 RT-3.5 RT-3.5 RT-3.5 RT-3.5 RT-3.5 RT-3.5 RT-3.5 RT-3.5 RT-3.5 RT-3.5 RT-3.5 RT-3.5 RT-3.5 RT-3.5 RT-3.5 RT-3.5 RT-3.5 RT-3.5 RT-3.5 RT-3.5 RT-3.5 RT-3.5 RT-3.5 RT-3.5 RT-3.5 RT-3.5 RT-3.5 RT-3.5 RT-3.5 RT-3.5 RT-3.5 RT-3.5 RT-3.5 RT-3.5 RT-3.5 RT-3.5 RT-3.5 RT-3.5 RT-3.5 RT-3.5 RT-3.5 RT-3.5 RT-3.5 RT-3.5 RT-3.5 RT-3.5 RT-3.5 RT-3.5 RT-3.5 RT-3.5 RT-3.5 RT-3.5 RT-3.5 RT-3.5 RT-3.5 RT-3.5 RT-3.5 RT-3.5 RT-3.5 RT-3.5 RT-3.5 RT-3.5 RT-3.5 RT-3.5 RT-3.5 RT-3.5 RT-3.5 RT-3.5 RT-3.5 RT-3.5 RT-3.5 RT-3.5 RT-3.5 RT-3.5 RT-3.5 RT-3.5 RT-3.5 RT-3.5 RT-3.5 RT-3.5 RT-3.5 RT-3.5 RT-3.5 RT-3.5 RT-3.5 RT-3.5 RT-3.5 RT-3.5 RT-3.5 RT-3.5 RT-3.5 RT-3.5 RT-3.5 RT-3.5 RT-3.5 RT-3.5 RT-3.5 RT-3.5 RT-3.5 RT-3.5 RT-3.5 RT-3.5 RT-3.5 RT-3.5 RT-3.5 RT-3.5 RT-3.5 RT-3.5 RT-3.5 RT-3.5 RT-3.5 RT-3.5 RT-3.5 RT-3.5 RT-3.5 RT-3.5 RT-3.5 RT-3.5 RT-3.5 RT-3.5 RT-3.5 RT-3.5 RT-3.5 RT-3.5 RT-3.5 RT-3.5 RT-3.5 RT-3.5 RT-3.5 RT-3.5 RT-3.5 RT-3.5 RT-3.5 RT-3.5 RT-3.5 RT-3.5 RT-3.5 RT-3.5 RT-3.5 RT-3.5 RT-3.5 RT-3.5 RT-3.5 RT-3.5 RT-3.5 RT-3.5 RT-3.5 RT-3.5 RT-3.5 RT-3.5 RT-3.5 RT-3.5 RT-3.5 RT-3.5 RT-3.5 RT-3.5 RT-3.5 RT-3.5 RT-3.5 RT-3.5 RT-3.5 RT-3.5 RT-3.5 RT-3.5 RT-3.5 RT-3.5 RT-3.5 RT-3.5 RT-3.5 RT-3.5 RT-3.5 RT-3.5 RT-3.5 RT-3.5 RT-3.5 RT-3.5 RT-3.5 RT-3.5 RT-3.5 RT-3.5 RT-3.5 RT-3.5 RT-3.5 RT-3.5 RT-3.5 RT-3.5 RT-3.5 RT-3.5 RT-3.5 RT-3.5 RT-3.5 RT-3.5 RT-3.5 RT-3.5 RT-3.5 RT-3.5 RT-3.5 RT-3.5 RT-3.5 RT-3.5 RT-3.5 RT-3.5 RT-3.5 RT-3.5 RT-3.5 RT-3.5 RT-3.5 RT-3.5 RT-3.5 RT-3.5 RT-3.5 RT-3.5 RT-3.5 RT-3.5 RT-3.5 RT-3.5 RT-3.5 RT-3.5 RT-3.5 RT-3.5 RT-3.5 RT-3.5 RT-3.5 RT-3.5 RT-3.5 RT-3.5 RT-3.5 RT-3.5 RT-3.5 RT-3.5 RT-3.5 RT-3.5 RT-3.5 RT-3.5 RT-3.5 RT-3.5 RT-3.5 RT-3.5 RT-3.5 RT-3.5 RT-3.5 RT-3.5 RT-3.5 RT-3.5 RT-3.5 RT-3.5 RT-3.5 RT-3.5 RT-3.5 RT-3.5 RT-3.5 RT-3.5 RT-3.5 RT-3.5 RT-3.5 RT-3.5 RT-3.5 RT-3.5 RT-3.5 RT-3.5 RT-3.5 RT-3.5 RT-3.5 RT-3.5 RT-3.5 RT-3.5 RT-3.5 RT-3.5 RT-3.5 RT-3.5 RT-3.5 RT-3.5 RT-3.5 RT-3.5 RT | 10 SOUTH CHICAGO 10 EAST SIDE 10 SOUTH CHICAGO | Unverified Partially Verified Verified Partially Verified Unverified | 9/20/1969 - 11/30/1999 - - |
| 26-08-102-028-0000 26-06-419-028-0000 26-03-30-602-029-0000 26-05-101-042-0000 21-31-422-037-0000 21-31-422-039-0000 26-05-310-018-0000 26-05-310-018-0000 26-05-101-038-0000 26-05-101-038-0000 26-05-102-038-0000 26-05-102-038-0000 26-05-102-038-0000 26-05-103-038-0000 26-05-103-038-0000 26-05-103-038-0000 26-05-103-038-0000 26-05-103-038-0000 26-05-103-038-0000 26-05-103-038-0000 26-05-103-038-0000 26-05-103-038-0000 26-05-103-038-0000 26-05-103-038-0000 26-05-103-038-0000 26-05-103-038-0000 26-05-103-038-0000 26-05-103-038-0000 26-05-103-038-0000 26-05-103-038-0000 | 9812 S EWING AVE 9370 S BRANDON AVE 12609 S EXCHANGE AVE 3320 E 88TH ST 2814 E 87TH ST 13435 S BRANDON AVE 9547 S EWING AVE 9027 S BURLEY AVE 9025 S MACKINAW AVE 3304 E 88TH ST 8845 S BURLEY AVE 8800 S BUFFALO AVE 8824 S BUFFALO AVE 8824 S BUFFALO AVE 8836 S BUFFALO AVE 8831 S BUFFALO AVE 8831 S BUFFALO AVE 8841 S BUFFALO AVE 8841 S BUFFALO AVE 8851 S BUFFALO AVE 8891 S BUFFALO AVE 8991 S BUFFALO AVE 8993 S BUTEY AVE 89930 S BURLEY AVE | Owned by City | POS-2 RS-2 RS-2 RS-2 B3-2 RT-4 C1-2 RS-3 RS-2 RS-2 RT-4 RT-3.5 RT-3.5 RT-3.5 RT-3.5 RT-3.5 RT-3.5 RT-3.5 RT-3.5 | 10 SOUTH CHICAGO 10 EAST SIDE 10 SOUTH CHICAGO | Unverified Partially Verified Verified Partially Verified Unverified | 9/20/1969 - 11/30/1999 - - |
| 26-08-102-028-0000 26-06-419-028-0000 26-03-30-60-029-0000 26-05-101-042-0000 21-31-422-037-0000 21-31-422-039-0000 26-05-310-018-0000 26-05-310-018-0000 26-05-101-038-0000 26-05-101-038-0000 26-05-102-038-0000 26-05-102-038-0000 26-05-102-038-0000 26-05-103-038-0000 26-05-103-038-0000 26-05-103-038-0000 26-05-103-038-0000 26-05-103-038-0000 26-05-103-038-0000 26-05-103-038-0000 26-05-103-038-0000 26-05-103-038-0000 26-05-103-038-0000 26-05-113-028-0000 26-05-113-028-0000 26-05-113-028-0000 26-05-113-028-0000 26-05-113-028-0000 26-05-113-028-0000 26-05-113-028-0000 26-05-113-028-0000 26-05-113-028-0000 26-05-113-028-0000 26-05-113-028-0000 | 9812 S EWING AVE 9370 S BRANDON AVE 12609 S EXCHANGE AVE 3320 E 88TH ST 2814 E 87TH ST 13435 S BRANDON AVE 9547 S EWING AVE 9027 S BURLEY AVE 9025 S MACKINAW AVE 3304 E 88TH ST 8845 S BURLEY AVE 8800 S BUFFALO AVE 8824 S BUFFALO AVE 8824 S BUFFALO AVE 8825 S BUFFALO AVE 8836 S BUFFALO AVE 8836 S BUFFALO AVE 8813 F S BUFFALO AVE 8813 F S BUFFALO AVE 8931 S BUFFALO AVE 8932 S BALTIMORE AVE 9132 S MACKINAW AVE 9133 S MACKINAW AVE 9132 S MACKINAW AVE 8930 S BALTIMORE AVE | Owned by City | POS-2 RS-2 RS-2 RS-2 RS-2 RS-3 RT-4 C1-2 RS-2 RS-2 RT-4 RT-3.5 RT-4 RT-4 RT-4 RT-4 RT-4 RT-4 RT-5 RT-4 | 10 SOUTH CHICAGO 10 FAST SIDE 10 SOUTH CHICAGO | Unverified Partially Verified Verified Partially Verified Unverified | 9/20/1969 - 11/30/1999 - - - |
| 26-08-102-028-0000 26-06-419-028-0000 26-03-306-029-0000 26-05-101-042-0000 21-31-422-037-0000 21-31-422-037-0000 26-05-310-018-0000 26-05-310-018-0000 26-05-110-008-0000 26-05-102-018-0000 26-05-102-018-0000 26-05-102-038-0000 26-05-102-038-0000 26-05-102-038-0000 26-05-103-007-0000 26-05-103-007-0000 26-05-103-007-0000 26-05-103-007-0000 26-05-103-007-0000 26-05-103-007-0000 26-05-103-007-0000 26-05-103-007-0000 26-05-103-007-0000 26-05-103-007-0000 26-05-113-002-0000 26-05-113-002-0000 26-05-113-002-0000 26-05-113-002-0000 26-05-113-002-0000 26-05-113-002-0000 | 9812 S EWING AVE 9370 S BRANDON AVE 12609 S EXCHANGE AVE 3320 E 88TH ST 2814 E 87TH ST 13435 S BRANDON AVE 9547 S EWING AVE 9027 S BURLEY AVE 9025 S MACKINAW AVE 3304 E 88TH ST 8840 S BURLEY AVE 8800 S BUFFALO AVE 8840 S BUFFALO AVE 8841 S BUFFALO AVE 8855 S BUFFALO AVE 8901 S BUFFALO AVE 8901 S BUFFALO AVE 8911 S BUFFALO AVE 8935 S BUFFALO AVE | Owned by City | POS-2 RS-2 RS-2 RS-2 B3-2 RT-4 C1-2 RS-3 RS-2 RS-2 RT-4 RT-3.5 RT-3.5 RT-3.5 RT-3.5 RT-3.5 RT-3.5 RT-3.5 RT-3.5 | 10 SOUTH CHICAGO 10 EAST SIDE 10 SOUTH CHICAGO | Unverified Partially Verified Verified Partially Verified Unverified | 9/20/1969 - 11/30/1999 - - - |
| 26-08-102-028-0000 26-05-101-042-0000 26-05-101-042-0000 21-31-422-037-0000 21-31-422-037-0000 21-31-422-039-0000 26-05-310-018-0000 26-05-310-018-0000 26-05-101-008-0000 26-05-101-008-0000 26-05-102-018-0000 26-05-102-018-0000 26-05-102-018-0000 26-05-102-018-0000 26-05-103-019-0000 26-05-103-019-0000 26-05-103-019-0000 26-05-103-019-0000 26-05-103-019-0000 26-05-113-022-0000 26-05-113-023-0000 26-05-113-028-0000 26-05-113-028-0000 26-05-113-028-0000 26-05-113-028-0000 26-05-113-028-0000 26-05-113-028-0000 26-05-113-028-0000 26-05-113-028-0000 26-05-113-028-0000 26-05-113-028-0000 26-05-113-028-0000 26-05-113-028-0000 26-05-113-028-0000 | 9812 S EWING AVE 9370 S BRANDON AVE 12609 S EXCHANGE AVE 3320 E 88TH ST 2814 E 87TH ST 12814 E 87TH ST 13435 S BRANDON AVE 9547 S EWING AVE 9027 S BURLEY AVE 9027 S BURLEY AVE 8002 S MACKINAW AVE 3304 E 88TH ST 8845 S BURLEY AVE 8800 S BUFFALO AVE 8838 S BUFFALO AVE 8838 S BUFFALO AVE 8838 S BUFFALO AVE 8935 S BALTIMORE AVE 8930 S BUFFALO AVE 8931 S BALTIMORE AVE 8931 S BALTIMORE AVE 8931 S BALTIMORE AVE | Owned by City | POS-2 RS-2 RS-2 RS-2 RS-2 RS-2 RT-4 C1-2 RS-3 RS-2 RT-4 RT-3.5 RT-3.5 RT-3.5 RT-3.5 RT-3.5 RT-3.5 RT-3.5 RT-4 RS-2 RT-4 RS-2 RT-4 RM-5 RT-4 | 10 SOUTH CHICAGO 10 EAST SIDE 10 SOUTH CHICAGO | Unverified Partially Verified Verified Partially Verified Unverified | 9/20/1969 - 11/30/1999 - - - |
| 26-08-102-028-0000 26-06-419-028-0000 26-03-30-6029-0000 26-05-101-042-0000 21-31-422-037-0000 21-31-422-037-0000 21-31-422-037-0000 26-05-310-018-0000 26-05-310-018-0000 26-05-110-008-0000 26-05-102-018-0000 26-05-102-018-0000 26-05-102-038-0000 26-05-102-038-0000 26-05-103-007-0000 26-05-103-007-0000 26-05-103-007-0000 26-05-103-007-0000 26-05-103-007-0000 26-05-103-007-0000 26-05-103-007-0000 26-05-113-007-0000 26-06-219-010-0000 26-06-219-010-0000 26-06-219-010-0000 26-06-218-013-0000 26-05-113-023-0000 26-05-113-023-0000 26-05-113-023-0000 26-06-218-026-0000 26-06-218-026-0000 26-06-218-026-0000 26-06-218-026-0000 | 9812 S EWING AVE 9370 S BRANDON AVE 12609 S EXCHANGE AVE 3320 E 88TH ST 2814 E 87TH ST 13435 S BRANDON AVE 9547 S EWING AVE 9027 S BURLEY AVE 9025 S MACKINAW AVE 3304 E 88TH ST 8840 S BURLEY AVE 8800 S BUFFALO AVE 8840 S BUFFALO AVE 8841 S BUFFALO AVE 8911 S BUFFALO AVE 8911 S BUFFALO AVE 8911 S BUFFALO AVE 8918 S BUFFALO AVE 8915 S BUFFALO AVE 8915 S BUFFALO AVE 8935 S BUFFALO AVE 8915 S BUFFALO AVE 8936 S BURLEY AVE 9118 S MACKINAW AVE 9118 S MACKINAW AVE 912 S BALTIMORE AVE 8910 S BALTIMORE AVE 8912 S BALTIMORE AVE | Owned by City | POS-2 RS-2 RS-2 RS-2 RS-2 RS-2 RT-4 C1-2 RS-3 RS-2 RT-4 RT-3.5 RT-3.5 RT-3.5 RT-3.5 RT-3.5 RT-3.5 RT-3.5 RT-4 RT-4 RT-4 RT-4 RT-4 RT-4 RT-4 RT-4 | 10 SOUTH CHICAGO 10 EAST SIDE 10 SOUTH CHICAGO | Unverified Partially Verified Verified Partially Verified Unverified | 9/20/1969 - 11/30/1999 - - - |
| 26-08-102-028-0000 26-06-419-028-0000 26-03-30-60-029-0000 26-05-101-042-0000 21-31-422-037-0000 21-31-422-039-0000 26-05-310-018-0000 26-05-310-018-0000 26-05-310-018-0000 26-05-101-038-0000 26-05-101-038-0000 26-05-102-038-0000 26-05-102-038-0000 26-05-102-038-0000 26-05-103-038-0000 26-05-103-038-0000 26-05-103-038-0000 26-05-103-038-0000 26-05-103-038-0000 26-05-103-038-0000 26-05-103-038-0000 26-05-103-038-0000 26-05-103-038-0000 26-05-113-028-0000 26-05-113-028-0000 26-05-113-028-0000 26-06-218-025-0000 26-06-218-025-0000 26-06-218-025-0000 26-06-218-025-0000 26-06-218-025-0000 26-06-218-025-0000 26-06-218-025-0000 26-06-218-025-0000 26-06-218-025-0000 26-06-218-025-0000 26-06-218-025-0000 26-06-218-025-0000 26-06-218-025-0000 26-06-218-025-0000 26-06-218-025-0000 26-06-218-025-0000 | 9812 S EWING AVE 9370 S BRANDON AVE 12609 S EXCHANGE AVE 3320 E 88TH ST 2814 E 87TH ST 13435 S BRANDON AVE 9547 S EWING AVE 9027 S BURLEY AVE 9025 S MACKINAW AVE 3304 E 88TH ST 8845 S BURLEY AVE 8800 S BUFFALO AVE 8845 S BURLEY AVE 8801 S BUFFALO AVE 8845 S BURLEY AVE 9034 S BUFFALO AVE 8841 S BUFFALO AVE 8841 S BUFFALO AVE 8841 S BUFFALO AVE 8841 S BUFFALO AVE 8931 S BUFFALO AVE 8913 S BUFFALO AVE 8930 S BURLEY AVE 9118 S MACKINAW AVE 9132 S MACKINAW AVE 9132 S MACKINAW AVE 9132 S BALTIMORE AVE 8912 S BALTIMORE AVE 8912 S BALTIMORE AVE 8912 S BALTIMORE AVE | Owned by City | POS-2 RS-2 RS-2 RS-2 RS-2 RS-2 RS-2 RT-4 C1-2 RS-3 RS-2 RT-4 RT-3.5 RT-3.5 RT-3.5 RT-3.5 RT-3.5 RT-3.5 RT-4 RT-4 RT-4 RT-4 RT-4 RT-4 RT-4 RT-4 | 10 SOUTH CHICAGO 10 EAST SIDE 10 SOUTH CHICAGO 10 SOUTH C | Unverified Partially Verified Verified Partially Verified Unverified | 9/20/1969 - 11/30/1999 - - - |
| 26-08-102-028-0000 26-06-419-028-0000 26-03-306-029-0000 26-05-101-042-0000 21-31-422-039-0000 26-31-403-013-0000 26-05-310-018-0000 26-05-310-018-0000 26-05-310-018-0000 26-05-101-038-0000 26-05-101-038-0000 26-05-102-038-0000 26-05-102-038-0000 26-05-102-038-0000 26-05-103-038-0000 26-05-103-038-0000 26-05-103-038-0000 26-05-103-038-0000 26-05-103-038-0000 26-05-103-038-0000 26-05-103-038-0000 26-05-103-038-0000 26-05-103-038-0000 26-05-103-038-0000 26-05-103-038-0000 26-05-113-028-0000 26-06-218-028-0000 26-06-218-028-0000 26-06-218-028-0000 26-06-218-038-0000 26-06-218-038-0000 26-06-218-038-0000 26-06-218-038-0000 26-06-218-038-00000 26-06-218-038-00000 26-06-218-038-00000 26-06-218-038-00000 26-06-218-038-00000 26-06-218-038-00000 26-31-204-033-00000 26-31-204-033-00000 26-31-204-033-00000 21-33-2204-045-00000 | 9812 S EWING AVE 9370 S BRANDON AVE 12609 S EXCHANGE AVE 3320 E 88TH ST 2814 E 87TH ST 13435 S BRANDON AVE 9547 S EWING AVE 9027 S BURLEY AVE 9025 S MACKINAW AVE 3304 E 88TH ST 8845 S BURLEY AVE 8800 S BUFFALO AVE 8845 S BURLEY AVE 8801 S BUFFALO AVE 8845 S BURLEY AVE 9034 S BUFFALO AVE 8841 S BUFFALO AVE 8841 S BUFFALO AVE 8841 S BUFFALO AVE 8913 S BURLEY AVE 9118 S MACKINAW AVE 9132 S MACKINAW AVE 9132 S MACKINAW AVE 9132 S BALTIMORE AVE 8912 S BALTIMORE AVE 8912 S BALTIMORE AVE 10556 S AVENUE L 2956 E 127TH ST 3312 E 1315T ST 3312 E 1315T ST 3315 SURLEY AVE | Owned by City | POS-2 RS-2 RS-2 RS-2 RS-2 RS-2 RT-4 C1-2 RS-2 RS-2 RT-4 RT-3.5 RT-3.5 RT-3.5 RT-3.5 RT-3.5 RT-3.5 RT-4 RT-4 RT-4 RM-5 RT-4 RT-4 RT-4 RT-4 RT-4 RT-4 RT-4 RT-4 | 10 SOUTH CHICAGO 10 EAST SIDE 10 SOUTH CHICAGO 10 SOUTH C | Unverified Partially Verified Verified Partially Verified Unverified | 9/20/1969 - 11/30/1999 - - - |
| 26-08-102-028-0000 26-05-101-042-0000 21-31-422-037-0000 21-31-422-037-0000 21-31-422-039-0000 26-05-310-018-0000 26-05-310-018-0000 26-05-310-018-0000 26-05-101-008-0000 26-05-101-008-0000 26-05-102-018-0000 26-05-102-018-0000 26-05-102-038-0000 26-05-102-038-0000 26-05-102-038-0000 26-05-103-0000 26-05-103-0000 26-05-103-0000 26-05-103-0000 26-05-103-0000 26-05-103-0000 26-05-103-0000 26-05-103-0000 26-05-103-0000 26-05-113-023-0000 26-05-113-023-0000 26-05-113-023-0000 26-05-113-023-0000 26-05-113-032-0000 26-05-113-032-0000 26-05-113-032-0000 26-05-113-032-0000 26-05-113-032-0000 26-05-113-032-0000 26-05-113-032-0000 26-05-113-032-0000 26-05-113-032-0000 26-05-113-032-0000 26-05-113-032-0000 26-05-113-032-0000 26-05-113-032-0000 26-05-113-032-0000 26-05-113-032-0000 26-05-113-032-0000 26-05-13-04-033-0000 26-05-31-04-033-0000 26-05-31-04-033-0000 26-05-31-04-04-0000 21-31-2-04-04-5-0000 | 9812 S EWING AVE 9370 S BRANDON AVE 12609 S EXCHANGE AVE 3320 E 88TH ST 2814 E 87TH ST 12814 E 87TH ST 13435 S BRANDON AVE 9547 S EWING AVE 9027 S BURLEY AVE 9025 S MACKINAW AVE 3304 E 88TH ST 8845 S BURLEY AVE 8800 S BUFFALO AVE 8800 S BUFFALO AVE 8838 S BUFFALO AVE 8838 S BUFFALO AVE 8838 S BUFFALO AVE 8838 S BUFFALO AVE 8901 S BUFFALO AVE 8901 S BUFFALO AVE 8901 S BUFFALO AVE 8910 S BUFFALO AVE 8910 S BUFFALO AVE 8910 S BUFFALO AVE 8935 S BALTIMORE AVE 8930 S BURLEY AVE 9118 S MACKINAW AVE 9125 S BALTIMORE AVE 8912 S BALTIMORE AVE 8912 S BALTIMORE AVE 10556 S AVENUE L 10566 S AVENUE L 10566 S AVENUE L 10566 S MUSKEGON AVE 8454 S BUFFALO AVE | Owned by City | POS-2 RS-2 RS-2 RS-2 RS-2 RS-2 RT-4 C1-2 RS-2 RT-4 RT-3.5 RT-3.5 RT-3.5 RT-3.5 RT-3.5 RT-3.5 RT-4 RT-4 RT-4 RT-4 RM-5 RT-4 RT-4 RM-5 RT-4 RT-4 RT-4 RT-4 RT-4 RT-4 RT-4 RT-4 | 10 SOUTH CHICAGO 10 EAST SIDE 10 SOUTH CHICAGO 10 FAST SIDE 10 SOUTH CHICAGO | Unverified Partially Verified Verified Verified Unverified | 9/20/1969 - 11/30/1999 - - - |
| 26-08-102-028-0000 26-06-419-028-0000 26-03-30-60-029-0000 26-05-101-042-0000 21-31-422-037-0000 21-31-422-037-0000 21-31-422-039-0000 26-03-101-018-0000 26-05-310-018-0000 26-05-110-008-0000 26-05-102-018-0000 26-05-102-018-0000 26-05-102-038-0000 26-05-102-038-0000 26-05-102-038-0000 26-05-103-007-0000 26-05-103-007-0000 26-05-103-007-0000 26-05-103-007-0000 26-05-103-007-0000 26-05-103-007-0000 26-05-113-002-0000 26-05-113-002-0000 26-06-218-018-0000 26-06-218-018-0000 26-06-218-018-0000 26-06-218-018-0000 26-06-218-018-0000 26-06-218-018-0000 26-06-218-018-0000 26-06-218-018-0000 26-06-218-018-0000 26-06-218-018-0000 26-06-218-018-0000 26-06-218-018-0000 26-06-218-018-0000 26-06-218-018-0000 26-06-218-018-0000 26-06-218-018-0000 26-06-213-038-0000 26-06-413-038-0000 26-06-413-038-00000 26-06-413-038-00000 | 9812 S EWING AVE 9370 S BRANDON AVE 12609 S EXCHANGE AVE 3320 E 88TH ST 2814 E 87TH ST 13435 S BRANDON AVE 9547 S EWING AVE 9027 S BURLEY AVE 9025 S MACKINAW AVE 3304 E 88TH ST 8840 S BURLEY AVE 8800 S BUFFALO AVE 8840 S BUFFALO AVE 8841 S BUFFALO AVE 8841 S BUFFALO AVE 8841 S BUFFALO AVE 8841 S BUFFALO AVE 8901 S BUFFALO AVE 8911 S BUFFALO AVE 8911 S BUFFALO AVE 8918 S BUFFALO AVE 8918 S BUFFALO AVE 8918 S BUFFALO AVE 8918 S BUFFALO AVE 8915 S BUFFALO AVE 8915 S BUFFALO AVE 8935 S BUFFALO AVE 8936 S BURLEY AVE 9118 S MACKINAW AVE 9132 S MACKINAW AVE 9132 S BALTIMORE AVE 8930 S BURLEY AVE 9118 S BALTIMORE AVE 118 S BURLEY S BURLEY AVE 1220 S BURLEY AVE 1220 S BURLEY AVE 1220 S BURLEY AVE | Owned by City | POS-2 RS-2 RS-2 RS-2 RS-2 RS-2 RS-2 RT-4 C1-2 RS-3 RS-2 RT-4 RT-3.5 RT-3.5 RT-3.5 RT-3.5 RT-3.5 RT-3.5 RT-4 RT-4 RT-4 RT-4 RT-4 RT-4 RT-4 RT-4 | 10 SOUTH CHICAGO 10 FAST SIDE 10 SOUTH CHICAGO | Unverified Partially Verified Verified Partially Verified Unverified | 9/20/1969 - 11/30/1999 - - - |
| 26-08-102-028-0000 26-06-149-028-0000 26-05-101-042-0000 21-31-422-037-0000 21-31-422-039-0000 26-31-0018-0000 26-31-0018-0000 26-31-0018-0000 26-05-310-018-0000 26-05-310-018-0000 26-05-101-008-0000 26-05-102-018-0000 26-05-102-018-0000 26-05-102-018-0000 26-05-102-018-0000 26-05-102-018-0000 26-05-103-0000 26-05-103-0000 26-05-103-0000 26-05-103-0000 26-05-103-0000 26-05-103-0000 26-05-103-0000 26-05-103-0000 26-05-103-0000 26-05-103-0000 26-05-103-0000 26-05-103-0000 26-05-103-0000 26-05-113-028-0000 26-05-113-028-0000 26-06-218-036-0000 26-06-218-036-0000 26-06-218-036-0000 26-06-311-036-0000 26-06-311-036-0000 26-06-311-036-0000 26-06-311-036-0000 26-06-311-036-0000 26-06-311-036-0000 26-06-413-030-00000 26-06-413-030-00000 26-06-413-030-00000 26-06-413-040-00000 | 9812 S EWING AVE 9370 S BRANDON AVE 12609 S EXCHANGE AVE 3320 E 88TH ST 2814 E 87TH ST 2814 E 87TH ST 13435 S BRANDON AVE 9547 S EWING AVE 9027 S BURLEY AVE 9025 S MACKINAW AVE 3304 E 88TH ST 8845 S BURLEY AVE 8800 S BUFFALO AVE 8830 S BUFFALO AVE 8838 S BUFFALO AVE 8838 S BUFFALO AVE 8838 S BUFFALO AVE 8838 S BUFFALO AVE 8835 S BUFFALO AVE 8835 S BUFFALO AVE 8855 S BUFFALO AVE 8935 S BALTIMORE AVE 9303 S BURLEY AVE 9312 S BUFFALO AVE 8935 S BALTIMORE AVE 9305 S BURLEY AVE 9132 S MACKINAW AVE 9132 S MACKINAW AVE 9132 S BUTHIMORE AVE 8912 S BALTIMORE AVE 8912 S BURLEY AVE 91356 S AVENUE L 2956 E 127TH ST 3312 E 131ST ST 9356 S MUSKEGON AVE 8454 S BURLEY AVE 9220 S BURLEY AVE | Owned by City | POS-2 RS-2 RS-2 RS-2 RS-2 RS-2 RS-2 RT-4 C1-2 RS-3 RS-2 RT-4 RT-3.5 RT-3.5 RT-3.5 RT-3.5 RT-3.5 RT-3.5 RT-4 RT-4 RT-4 RT-4 RT-4 RT-4 RT-4 RT-4 | 10 SOUTH CHICAGO 10 FAST SIDE 10 SOUTH CHICAGO | Unverified Partially Verified Verified Partially Verified Verified Unverified | 9/20/1969 - 11/30/1999 - - - |
| 26-08-102-028-0000 26-06-419-028-0000 26-03-306-029-0000 26-05-101-042-0000 21-31-422-037-0000 21-31-422-037-0000 25-31-403-013-0000 26-05-310-018-0000 26-05-310-018-0000 26-05-101-008-0000 26-05-101-008-0000 26-05-102-018-0000 26-05-102-018-0000 26-05-102-033-0000 26-05-102-033-0000 26-05-103-033-0000 26-05-103-031-0000 26-05-103-0000 26-05-103-0000 26-05-103-0000 26-05-103-00000 26-05-103-0000 26-05-103-0000 26-05-103-0000 26-05-103-0000 26-05-103-0000 26-05-113-023-0000 26-06-218-025-0000 26-06-218-025-0000 26-06-218-025-0000 26-06-218-025-0000 26-06-321-033-0000 26-06-321-036-0000 26-06-321-036-0000 26-06-321-036-0000 26-06-321-036-0000 26-06-321-036-00000 26-06-413-032-00000 26-06-413-032-00000 26-06-413-032-00000 26-06-413-032-00000 26-06-413-032-00000 26-06-413-032-00000 26-06-413-032-00000 26-06-413-032-00000 26-06-413-032-000000 26-06-413-032-000000000000000000000000000000000 | 9812 S EWING AVE 9370 S BRANDON AVE 12609 S EXCHANGE AVE 3320 E 88TH ST 2814 E 87TH ST 12814 E 87TH ST 13435 S BRANDON AVE 9547 S EWING AVE 9027 S BURLEY AVE 9025 S MACKINAW AVE 3304 E 88TH ST 8845 S BURLEY AVE 8800 S BUFFALO AVE 8800 S BUFFALO AVE 8838 S BUFFALO AVE 8838 S BUFFALO AVE 8838 S BUFFALO AVE 8838 S BUFFALO AVE 8931 S BUFFALO AVE 8901 S BUFFALO AVE 8901 S BUFFALO AVE 8911 S BUFFALO AVE 8911 S BUFFALO AVE 8931 S BUFFALO AVE 8932 S BUFFALO AVE 8330 S BURLEY AVE 3302 E 92ND ST 8910 S BALTIMORE AVE 10556 S AVENUE L 2956 E 127TH ST 3312 E 131ST ST 3365 S MUSKEGON AVE 8454 S BURLEY AVE 220 S BURLEY AVE 2206 E 93RD ST 2224 S BURLEY AVE | Owned by City | POS-2 RS-2 RS-2 RS-2 RS-2 RS-2 RS-3 RS-2 RT-4 RS-3 RS-2 RT-4 RT-3.5 RT-3 | 10 SOUTH CHICAGO 10 EAST SIDE 10 SOUTH CHICAGO | Unverified Partially Verified Verified Verified Inverified Unverified | 9/20/1969 - 11/30/1999 - - - |
| 26-08-102-028-0000 26-06-149-028-0000 26-05-101-042-0000 21-31-422-037-0000 21-31-422-039-0000 26-31-0018-0000 26-31-0018-0000 26-31-0018-0000 26-05-310-018-0000 26-05-310-018-0000 26-05-101-008-0000 26-05-102-018-0000 26-05-102-018-0000 26-05-102-018-0000 26-05-102-018-0000 26-05-102-018-0000 26-05-103-0000 26-05-103-0000 26-05-103-0000 26-05-103-0000 26-05-103-0000 26-05-103-0000 26-05-103-0000 26-05-103-0000 26-05-103-0000 26-05-103-0000 26-05-103-0000 26-05-103-0000 26-05-103-0000 26-05-113-028-0000 26-05-113-028-0000 26-06-218-036-0000 26-06-218-036-0000 26-06-218-036-0000 26-06-311-036-0000 26-06-311-036-0000 26-06-311-036-0000 26-06-311-036-0000 26-06-311-036-0000 26-06-311-036-0000 26-06-413-030-00000 26-06-413-030-00000 26-06-413-030-00000 26-06-413-040-00000 | 9812 S EWING AVE 9370 S BRANDON AVE 12609 S EXCHANGE AVE 3320 E 88TH ST 2814 E 87TH ST 13435 S BRANDON AVE 9547 S EWING AVE 9027 S BURLEY AVE 9025 S MACKINAW AVE 3304 E 88TH ST 8840 S BURLEY AVE 8800 S BUFFALO AVE 8840 S BUFFALO AVE 8841 S BUFFALO AVE 8842 S BUFFALO AVE 8841 S BUFFALO AVE 8841 S BUFFALO AVE 8911 S BUFFALO AVE 8915 S BUTFALO AVE 8915 S BUTFALO AVE 8915 S BUTFALO AVE 8915 S BUTFALO AVE 8935 S BUTFALO AVE 8936 S BUTFALO AVE 8931 S BALTIMORE AVE 8931 S BALTIMORE AVE 9132 S MACKINAW AVE 1132 S BALTIMORE AVE 10556 S AVENUE L 2956 E 127TH ST 3312 E 131ST ST 9336 S MUSKEGON AVE 8454 S BURLEY AVE 220 S BURLEY AVE 1220 S BURLEY AVE 10120 S COMMERCIAL AVE 9858 S EWING AVE | Owned by City | POS-2 RS-2 RS-2 RS-2 RS-2 RS-2 RS-2 RT-4 C1-2 RS-3 RS-2 RT-4 RT-3.5 RT-3.5 RT-3.5 RT-3.5 RT-3.5 RT-3.5 RT-4 RT-4 RT-4 RT-4 RT-4 RT-4 RT-4 RT-4 | 10 SOUTH CHICAGO 10 FAST SIDE 10 SOUTH CHICAGO 10 FAST SIDE 10 SOUTH CHICAGO | Unverified Partially Verified Verified Partially Verified Verified Unverified | 9/20/1969 - 11/30/1999 - - - |
| 26-08-102-028-0000 26-06-419-028-0000 26-03-30-60-029-0000 26-31-30-60-029-0000 21-31-422-037-0000 21-31-422-037-0000 21-31-422-039-0000 26-03-101-018-0000 26-05-310-018-0000 26-05-110-008-0000 26-05-102-018-0000 26-05-102-018-0000 26-05-102-038-0000 26-05-102-038-0000 26-05-102-038-0000 26-05-103-007-0000 26-05-103-007-0000 26-05-103-007-0000 26-05-103-007-0000 26-05-103-007-0000 26-05-103-007-0000 26-05-113-007-0000 26-06-219-010-0000 26-06-219-010-0000 26-06-218-026-0000 26-06-218-026-0000 26-06-218-026-0000 26-06-218-026-0000 26-06-218-026-0000 26-06-218-026-0000 26-06-218-026-0000 26-06-218-026-0000 26-06-218-026-0000 26-06-218-026-0000 26-06-218-026-0000 26-06-413-030-0000 26-06-413-030-0000 26-06-413-030-0000 26-06-413-030-0000 26-06-413-030-0000 26-06-413-030-0000 26-06-413-040-0000 26-06-413-040-0000 26-06-413-040-0000 26-06-413-040-0000 | 9812 S EWING AVE 9370 S BRANDON AVE 12609 S EXCHANGE AVE 3320 E 88TH ST 2814 E 87TH ST 12814 E 87TH ST 13435 S BRANDON AVE 9547 S EWING AVE 9027 S BURLEY AVE 9025 S MACKINAW AVE 3304 E 88TH ST 8845 S BURLEY AVE 8800 S BUFFALO AVE 8800 S BUFFALO AVE 8838 S BUFFALO AVE 8838 S BUFFALO AVE 8838 S BUFFALO AVE 8838 S BUFFALO AVE 8931 S BUFFALO AVE 8901 S BUFFALO AVE 8901 S BUFFALO AVE 8911 S BUFFALO AVE 8911 S BUFFALO AVE 8931 S BUFFALO AVE 8932 S BUFFALO AVE 8330 S BURLEY AVE 3302 E 92ND ST 8910 S BALTIMORE AVE 10556 S AVENUE L 2956 E 127TH ST 3312 E 131ST ST 3365 S MUSKEGON AVE 8454 S BURLEY AVE 220 S BURLEY AVE 2206 E 93RD ST 2224 S BURLEY AVE | Owned by City | POS-2 RS-2 RS-2 RS-2 RS-2 RS-2 RS-2 RT-4 C1-2 RS-3 RS-2 RT-4 RT-3.5 RT-3.5 RT-3.5 RT-3.5 RT-3.5 RT-3.5 RT-4 RT-4 RT-4 RT-4 RT-4 RT-4 RT-4 RT-4 | 10 SOUTH CHICAGO 10 EAST SIDE 10 SOUTH CHICAGO | Unverified Partially Verified Verified Partially Verified Verified Unverified | 9/20/1969 - 11/30/1999 |
| 26-08-102-028-0000 26-05-101-042-0000 21-31-422-037-0000 21-31-422-039-0000 26-05-101-042-0000 21-31-422-039-0000 26-31-403-013-0000 26-05-310-018-0000 26-05-310-018-0000 26-05-101-008-0000 26-05-102-018-0000 26-05-102-018-0000 26-05-102-018-0000 26-05-102-018-0000 26-05-102-018-0000 26-05-103-0000 26-05-103-0000 26-05-103-0000 26-05-103-0000 26-05-103-0000 26-05-113-022-0000 26-05-113-023-0000 26-05-113-023-0000 26-05-113-028-0000 26-05-113-028-0000 26-05-113-028-0000 26-05-113-028-0000 26-05-113-028-0000 26-05-113-028-0000 26-06-218-038-0000 26-06-218-038-0000 26-06-311-048-0000 26-06-311-048-0000 26-06-413-040-0000 26-06-413-040-0000 26-06-413-040-0000 26-06-413-040-0000 26-06-413-040-0000 26-06-413-040-0000 26-06-413-040-0000 26-06-413-040-0000 26-06-413-040-0000 26-07-164-007-00000 26-08-102-042-00000 | 9812 S EWING AVE 9370 S BRANDON AVE 12609 S EXCHANGE AVE 3320 E 88TH ST 2814 E 87TH ST 2814 E 87TH ST 13435 S BRANDON AVE 9547 S EWING AVE 9027 S BURLEY AVE 9025 S MACKINAW AVE 3304 E 88TH ST 8845 S BURLEY AVE 8800 S BUFFALO AVE 8830 S BUFFALO AVE 8838 S BUFFALO AVE 8838 S BUFFALO AVE 8838 S BUFFALO AVE 8835 S BUFFALO AVE 8901 S BUFFALO AVE 8901 S BUFFALO AVE 8911 S BUFFALO AVE 8925 S BALTIMORE AVE 8930 S BURLEY AVE 9118 S MACKINAW AVE 9125 S MACKINAW AVE 9125 S BALTIMORE AVE 8912 S BURLEY AVE 9220 S BURLEY AVE 9220 S BURLEY AVE 9220 S BURLEY AVE | Owned by City | POS-2 RS-2 RS-2 RS-2 RS-2 RS-2 RS-3 RS-2 RT-4 C1-2 RS-3 RS-2 RT-4 RT-3.5 RT-3.5 RT-3.5 RT-3.5 RT-3.5 RT-3.5 RT-3.5 RT-4 RS-2 RT-4 RT-4 POS-2 RS-3 RS-2 RS-4 RT-4 RT-4 POS-2 RS-3 RS-2 RS-2 RS-2 RS-2 RS-2 RS-2 RS-2 RS-2 | 10 SOUTH CHICAGO 10 FAST SIDE 10 SOUTH CHICAGO | Unverified Partially Verified Verified Partially Verified Verified Unverified | 9/20/1969 - 11/30/1999 |
| 26-08-102-028-0000 26-06-419-028-0000 26-03-306-029-0000 26-05-101-042-0000 21-31-422-037-0000 21-31-422-037-0000 21-31-422-037-0000 26-05-310-018-0000 26-05-310-018-0000 26-05-101-008-0000 26-05-101-008-0000 26-05-102-038-0000 26-05-102-038-0000 26-05-102-038-0000 26-05-102-038-0000 26-05-102-038-0000 26-05-103-00000 26-05-108-001-00000 26-05-108-001-00000 26-05-108-001-00000 26-05-108-001-00000 26-05-108-001-00000 26-05-108-001-00000 26-05-108-001-00000 26-06-218-028-00000 26-06-218-028-00000 26-06-218-028-00000 26-06-311-0328-00000 26-06-311-0328-00000 26-06-311-038-00000 26-06-311-038-00000 26-06-311-038-00000 26-06-311-038-00000 26-06-311-038-000000 26-06-311-038-0000000000000000000000000000000 | 9812 S EWING AVE 9370 S BRANDON AVE 12609 S EXCHANGE AVE 3320 E 88TH ST 2814 E 87TH ST 12814 E 87TH ST 13435 S BRANDON AVE 9547 S EWING AVE 9027 S BURLEY AVE 9025 S MACKINAW AVE 3304 E 88TH ST 8805 S BURLEY AVE 8800 S BUFFALO AVE 8800 S BUFFALO AVE 8815 S BUFFALO AVE 8836 S BUFFALO AVE 8835 S BUFFALO AVE 8835 S BUFFALO AVE 8835 S BUFFALO AVE 8913 S BUFFALO AVE 8901 S BUFFALO AVE 8901 S BUFFALO AVE 8911 S BUFFALO AVE 8915 S BALTIMORE AVE 8930 S BURLEY AVE 9118 S MACKINAW AVE 3302 E 92ND ST 8910 S BALTIMORE AVE 1332 E MACKINAW AVE 3302 E 92ND ST 9316 S AVENUE L 2956 E 127TH ST 3316 S AVENUE L 2956 E 127TH ST 3312 E 131ST ST 3356 S MUSKEGON AVE 8454 S BURLEY AVE 9202 S BURLEY AVE 9202 S BURLEY AVE 9202 S BURLEY AVE 9202 S BURLEY AVE | Owned by City | POS-2 RS-2 RS-2 RS-2 RS-2 RS-2 RS-3 RS-2 RT-4 RT-3.5 RS-3 RT-3.5 | 10 SOUTH CHICAGO 10 EAST SIDE 10 SOUTH CHICAGO 10 SOUTH C | Unverified Partially Verified Verified Partially Verified Unverified Verified Verified Verified Verified Verified Verified Verified Verified | 9/20/1969 - 11/30/1999 |
| 26-08-102-028-0000 26-06-419-028-0000 26-05-101-042-0000 21-31-422-037-0000 21-31-422-037-0000 21-31-422-039-0000 26-05-310-018-0000 26-05-310-018-0000 26-05-110-008-0000 26-05-101-035-0000 26-05-102-038-0000 26-05-102-038-0000 26-05-102-038-0000 26-05-102-038-0000 26-05-102-038-0000 26-05-102-038-0000 26-05-103-00000 26-05-108-001-00000 26-05-108-001-00000 26-05-108-001-00000 26-05-108-001-00000 26-05-108-001-00000 26-05-108-001-00000 26-05-108-001-00000 26-06-218-001-00000 26-06-218-001-00000 26-06-218-001-00000 26-06-321-038-00000 26-06-321-038-00000 26-06-31-038-000000 26-06-31-04-000000 26-06-31-04-000000 26-06-413-040-00000 26-06-413-040-00000 26-06-413-040-00000 26-06-413-040-00000 26-06-413-040-00000 26-06-413-040-00000 26-08-110-008-00000 26-08-110-008-00000 26-08-110-008-00000 26-08-110-008-00000 26-08-110-008-00000 26-08-110-008-00000 | 9812 S EWING AVE 9370 S BRANDON AVE 12609 S EXCHANGE AVE 3320 E 88TH ST 2814 E 87TH ST 12814 E 87TH ST 13435 S BRANDON AVE 9547 S EWING AVE 9027 S BURLEY AVE 9025 S MACKINAW AVE 3304 E 88TH ST 8840 S BURLEY AVE 8800 S BUFFALO AVE 8800 S BUFFALO AVE 8815 S BUFFALO AVE 8836 S BUFFALO AVE 8836 S BUFFALO AVE 8835 S BUFFALO AVE 8835 S BUFFALO AVE 8815 S BUFFALO AVE 8901 S BUFFALO AVE 8901 S BUFFALO AVE 8901 S BUFFALO AVE 8901 S BUFFALO AVE 8918 S BUFFALO AVE 8918 S BUFFALO AVE 8910 S BUFFALO AVE 8910 S BUFFALO AVE 8915 S BALTIMORE AVE 1325 MACKINAW AVE 1320 E 92ND ST 8910 S BALTIMORE AVE 1325 MACKINAW AVE 1331E 131ST ST 1336 S AWUSKEGON AVE 8454 S BURLEY AVE 12056 E 127TH ST 1316 S AVUSKEGON AVE 8454 S BURLEY AVE 12056 E 93RD ST 1224 S BURLEY AVE 12010 S COMMERCIAL AVE 9888 S EWINIG AVE 10120 S COMMERCIAL AVE 9921 S EWINIG AVE 12120 S COMMERCIAL AVE 9921 S EWINIG AVE 12120 S COMMERCIAL AVE | Owned by City | POS-2 RS-2 RS-2 RS-2 RS-2 RS-2 RS-3 RS-2 RT-4 RT-3.5 RS-3 RT-3.5 | 10 SOUTH CHICAGO 10 EAST SIDE 10 SOUTH CHICAGO 10 SOUTH DEERING 10 EAST SIDE 10 SOUTH DEERING 10 EAST SIDE 10 SOUTH DEERING 10 SOUTH CHICAGO 10 SOUTH CHICAGO | Unverified Partially Verified Verified Verified Unverified | 9/20/1969 - 11/30/1999 |
| 26-08-102-028-0000 26-06-419-028-0000 26-03-30-60-029-0000 26-31-01-042-0000 21-31-422-039-0000 26-31-01-042-0000 26-03-101-018-0000 26-03-101-018-0000 26-03-110-008-0000 26-03-110-008-0000 26-03-102-038-0000 26-03-102-038-0000 26-03-102-038-0000 26-03-102-038-0000 26-03-103-003-0000 26-03-103-003-0000 26-03-103-003-0000 26-03-103-003-0000 26-03-103-003-0000 26-03-103-003-0000 26-03-103-003-0000 26-03-103-003-0000 26-03-103-003-0000 26-03-103-003-0000 26-03-113-023-0000 26-03-113-023-0000 26-03-113-023-0000 26-03-113-023-0000 26-03-113-023-0000 26-03-123-036-0000 26-03-123-036-0000 26-03-123-036-0000 26-03-123-036-0000 26-03-13-04-033-0000 26-03-13-04-033-0000 26-03-13-04-033-0000 26-03-13-04-033-0000 26-03-13-04-033-0000 26-03-13-04-033-0000 26-03-13-04-030-0000 26-03-13-04-0000 26-03-13-04-0000 26-03-13-04-0000 26-03-13-04-0000 26-03-13-04-0000 26-03-13-04-0000 26-03-13-04-00000 26-03-13-04-00000 26-03-104-008-0000 26-03-104-008-0000 26-03-104-008-0000 26-03-104-008-0000 26-03-104-008-0000 26-03-24-031-0000 26-06-224-031-0000 | 9812 S EWING AVE 9370 S BRANDON AVE 12609 S EXCHANGE AVE 3320 E 88TH ST 2814 E 87TH ST 13435 S BRANDON AVE 9547 S EWING AVE 9027 S BURLEY AVE 9025 S MACKINAW AVE 3304 E 88TH ST 8840 S BURLEY AVE 8800 S BUFFALO AVE 8800 S BUFFALO AVE 8841 S BUFFALO AVE 8842 S BUFFALO AVE 8843 S BUFFALO AVE 8841 S BUFFALO AVE 8913 S BUFFALO AVE 9034 S BUFFALO AVE 9034 S BUFFALO AVE 8913 S BUFFALO AVE 8913 S BUFFALO AVE 8913 S BUFFALO AVE 8913 S BUFFALO AVE 8915 S BUFFALO AVE 8915 S BALTIMORE AVE 8915 S BALTIMORE AVE 9132 S MACKINAW AVE 9132 S MACKINAW AVE 9132 S BALTIMORE AVE 8912 S BALTIMORE AVE 8912 S BALTIMORE AVE 8912 S BALTIMORE AVE 10556 S AVENUE L 2956 E 127TH ST 3312 E 131S TS 9365 S MUSKEGON AVE 8454 S BURLEY AVE 9220 S BURLEY AVE 9210 S COMMERCIAL AVE 9888 S EWING AVE 10120 S COMMERCIAL AVE 9888 S EWING AVE 10120 S CARONDOLET AVE 2812 E 87TH ST 8739 S BUFFALO AVE | Owned by City | POS-2 RS-2 RS-2 RS-2 RS-2 RS-2 RS-2 RS-3 RS-2 RT-4 RT-3.5 RS-3 RT-3.5 RT-3.5 RT-3.5 RT-3.5 RT-3.5 RT-3.5 RT-4 RT-4 RT-4 RT-4 RT-4 RT-4 RT-4 RT-4 | 10 SOUTH CHICAGO 10 FAST SIDE 10 SOUTH CHICAGO 10 SOUTH DEERING 10 EAST SIDE | Unverified Partially Verified Verified Verified Verified Unverified | 9/20/1969 - 11/30/1999 |
| 26-08-102-028-0000 26-05-101-042-0000 21-31-422-037-0000 21-31-422-037-0000 21-31-422-039-0000 26-05-310-018-0000 26-05-310-018-0000 26-05-310-018-0000 26-05-310-018-0000 26-05-110-008-0000 26-05-102-018-0000 26-05-102-018-0000 26-05-102-018-0000 26-05-102-018-0000 26-05-102-018-0000 26-05-103-0010-0000 26-05-103-017-0000 26-05-103-017-0000 26-05-103-017-0000 26-05-113-028-0000 26-05-113-028-0000 26-05-113-028-0000 26-05-113-028-0000 26-05-113-028-0000 26-05-113-028-0000 26-05-113-028-0000 26-05-113-028-0000 26-06-218-05-0000 26-06-218-05-0000 26-06-311-0000 26-06-311-0000 26-06-311-0000 26-06-311-0000 26-06-311-0000 26-06-311-00000 26-06-311-00000 26-06-311-00000 26-06-413-040-0000 26-06-413-040-0000 26-06-413-040-0000 26-06-413-040-0000 26-06-410-008-0000 26-06-110-008-0000 26-31-10-110-00000 26-31-10-110-110-00000 26-06-225-011-00000 25-06-225-011-00000 | 9812 S EWING AVE 9370 S BRANDON AVE 12609 S EXCHANGE AVE 3320 E 88TH ST 2814 E 87TH ST 12814 E 87TH ST 13435 S BRANDON AVE 9547 S EWING AVE 9027 S BURLEY AVE 9025 S MACKINAW AVE 3304 E 88TH ST 8845 S BURLEY AVE 8800 S BUFFALO AVE 8800 S BUFFALO AVE 8838 S BUFFALO AVE 8838 S BUFFALO AVE 8838 S BUFFALO AVE 8931 S BUFFALO AVE 8901 S BUFFALO AVE 8911 S BUFFALO AVE 8911 S BUFFALO AVE 8925 S BALTIMORE AVE 8930 S BURLEY AVE 118 S MACKINAW AVE 118 S MACKINAW AVE 118 S MACKINAW AVE 1292 S SALTIMORE AVE 8912 S BALTIMORE AVE 8912 S BALTIMORE AVE 8912 S BALTIMORE AVE 8912 S BUFFALO AVE 8913 S BUFFALO AVE 8912 S BURLEY AVE 10125 S GOMMERCIAL AVE 9921 S EWING AVE 10126 S COMMERCIAL AVE 9921 S EWING AVE 10126 S COMMERCIAL AVE 9921 S EWING AVE 12600 S CARONDOLET AVE 18739 S BUFFALO AVE 9040 S HOUSTON AVE | Owned by City | POS-2 RS-2 RS-2 RS-2 RS-2 RS-2 RS-2 RT-4 C1-2 RS-3 RS-2 RT-4 RT-3.5 RT-3 | 10 SOUTH CHICAGO 10 FAST SIDE 10 SOUTH CHICAGO 10 SOUTH DEERING 10 FAST SIDE 10 SOUTH DEERING 10 FAST SIDE 10 SOUTH CHICAGO | Unverified Partially Verified Verified Partially Verified Verified Unverified | 9/20/1969 - 11/30/1999 |
| 26-08-102-028-0000 26-06-419-028-0000 26-05-101-042-0000 21-31-422-037-0000 21-31-422-037-0000 21-31-422-039-0000 26-05-310-018-0000 26-05-310-018-0000 26-05-110-008-0000 26-05-101-035-0000 26-05-102-038-0000 26-05-102-038-0000 26-05-102-038-0000 26-05-102-038-0000 26-05-102-038-0000 26-05-102-038-0000 26-05-103-00000 26-05-103-0000 26-05-103-0000 26-05-103-0000 26-05-103-0000 26-05-103-0000 26-05-103-0000 26-05-103-0000 26-05-103-0000 26-05-103-0000 26-06-218-0000 26-06-218-0000 26-06-218-0000 26-06-218-0000 26-06-312-038-0000 26-06-313-038-0000 26-06-313-038-0000 26-06-313-038-0000 26-06-313-038-0000 26-06-313-038-0000 26-06-31-038-0000 26-06-31-038-0000 26-06-31-038-0000 26-06-31-038-0000 26-06-31-038-0000 26-06-413-038-0000 26-06-413-038-0000 26-06-413-038-0000 26-06-413-038-0000 26-06-413-038-0000 26-06-413-038-0000 26-07-164-008-0000 26-08-100-08-0000 26-08-100-08-0000 26-08-110-008-0000 26-06-224-031-0000 26-06-224-031-0000 26-06-224-031-0000 26-06-224-031-0000 26-06-224-031-0000 26-06-224-031-0000 26-06-225-011-0000 26-06-225-011-0000 26-06-225-011-0000 | 9812 S EWING AVE 9370 S BRANDON AVE 12609 S EXCHANGE AVE 3320 E 88TH ST 2814 E 87TH ST 12814 E 87TH ST 13435 S BRANDON AVE 9547 S EWING AVE 9027 S BURLEY AVE 9025 S MACKINAW AVE 3304 E 88TH ST 8805 S BURLEY AVE 8800 S BUFFALO AVE 8800 S BUFFALO AVE 8815 S BUFFALO AVE 8836 S BUFFALO AVE 8836 S BUFFALO AVE 8836 S BUFFALO AVE 8835 S BUFFALO AVE 8815 S BUFFALO AVE 8901 S BUFFALO AVE 8903 S BALTIMORE AVE 1325 MACKINAW AVE 1320 E 92ND ST 8910 S BALTIMORE AVE 10556 S AVENUE L 2956 E 127TH ST 3312 E 1315T ST 3365 S MUSKEGON AVE 8454 S BURLEY AVE 2006 E 93RD ST 9224 S BURLEY AVE 10120 S COMMERCIAL AVE 9888 S EWING AVE 10120 S COMMERCIAL AVE 9981 S EVINING AVE 12600 S CARONDOLET AVE 8812 E 87TH ST 8793 S BUFFALO AVE 9000 S BALTIMORE AVE | Owned by City | POS-2 RS-2 RS-2 RS-2 RS-2 RS-2 RS-3 RS-2 RT-4 RT-3.5 RS-3 RS-3 RT-3.5 RT-4 RT-4 RT-4 RT-4 RT-4 RT-4 RT-4 RT-4 | 10 SOUTH CHICAGO 10 EAST SIDE 10 SOUTH CHICAGO | Unverified Partially Verified Verified Verified Unverified | 9/20/1969 - 11/30/1999 |
| 26-08-102-028-0000 26-05-101-042-0000 21-31-422-037-0000 21-31-422-037-0000 21-31-422-039-0000 26-05-101-042-0000 26-05-310-018-0000 26-05-310-018-0000 26-05-310-018-0000 26-05-310-018-0000 26-05-102-038-0000 26-05-102-038-0000 26-05-102-038-0000 26-05-102-038-0000 26-05-103-038-0000 26-05-103-038-0000 26-05-103-038-0000 26-05-103-038-0000 26-05-103-038-0000 26-05-103-038-0000 26-05-103-038-0000 26-05-103-038-0000 26-05-103-038-0000 26-05-103-038-0000 26-05-103-038-0000 26-05-103-038-0000 26-05-113-038-0000 26-05-113-038-0000 26-06-218-038-0000 26-06-218-038-0000 26-06-218-038-0000 26-06-313-038-0000 26-06-313-038-0000 26-06-313-038-0000 26-06-313-038-0000 26-06-313-038-0000 26-06-313-038-0000 26-06-413-038-0000 26-06-413-038-0000 26-06-413-038-0000 26-06-413-040-0000 26-06-413-040-0000 26-06-113-042-0000 26-07-164-008-0000 26-08-110-048-0000 26-08-110-048-0000 26-06-215-011-010-0000 26-06-225-011-0000 26-06-225-011-0000 26-06-225-011-0000 26-06-215-110-035-0000 | 9812 S EWING AVE 9370 S BRANDON AVE 12609 S EXCHANGE AVE 3320 E 88TH ST 2814 E 87TH ST 13435 S BRANDON AVE 9547 S EWING AVE 9027 S BURLEY AVE 9025 S MACKINAW AVE 3304 E 88TH ST 8840 S BURLEY AVE 8800 S BUFFALO AVE 8840 S BUFFALO AVE 8841 S BUFFALO AVE 8842 S BUFFALO AVE 8843 S BUFFALO AVE 8841 S BUFFALO AVE 8913 S BUFFALO AVE 8913 S BUFFALO AVE 8913 S BUFFALO AVE 8913 S BUFFALO AVE 8914 S BUFFALO AVE 8915 S BUFFALO AVE 8915 S BUFFALO AVE 8935 S BUFFALO AVE 8935 S BUFFALO AVE 8936 S BUFFALO AVE 8936 S BUFFALO AVE 8936 S BUFFALO AVE 8936 S BURLEY AVE 9118 S MACKINAW AVE 9132 S MACKINAW AVE 9132 S BALTIMORE AVE 8936 S BURLEY AVE 10565 S AVENUE L 2956 E 127TH ST 3312 E 131ST ST 9356 S MUSKEGON AVE 8454 S BURLEY AVE 920 S BURLEY AVE 10120 S COMMERCIAL AVE 9888 S EWING AVE 10120 S COMMERCIAL AVE 9888 S EWING AVE 10120 S COMMERCIAL AVE 9921 S EWING AVE 10120 S CARONDOLET AVE 2812 E 87TH ST 339 S BUFFALO AVE | Owned by City | POS-2 RS-2 RS-2 RS-2 RS-2 RS-2 RS-3 RS-2 RT-4 RT-3.5 RS-3 RS-3 RT-3.5 RT-3.5 RT-3.5 RT-3.5 RT-3.5 RT-3.5 RT-4 RT-4 RT-4 RT-4 RT-4 RT-4 RT-4 RS-2 RS-2 RS-2 RS-2 RS-2 RS-2 RS-2 RS-3 RS-2 RS-2 RS-3 RS-2 RS-2 RS-2 RS-2 RS-3 RS-2 RT-4 RS-2 RS-2 RS-2 RS-2 RS-2 RS-2 RS-2 RS-2 | 10 SOUTH CHICAGO 10 FAST SIDE 10 SOUTH CHICAGO | Unverified Partially Verified Verified Partially Verified Verified Unverified | 9/20/1969 - 11/30/1999 |
| 26-08-102-028-0000 26-05-101-042-0000 21-31-422-037-0000 21-31-422-039-0000 26-05-101-042-0000 21-31-422-039-0000 26-31-0018-0000 26-05-310-018-0000 26-05-310-018-0000 26-05-110-038-0000 26-05-110-038-0000 26-05-102-038-0000 26-05-102-038-0000 26-05-102-038-0000 26-05-103-038-0000 26-05-103-038-0000 26-05-103-038-0000 26-05-103-038-0000 26-05-103-038-0000 26-05-103-038-0000 26-05-103-038-0000 26-05-113-028-0000 26-05-113-028-0000 26-05-113-028-0000 26-05-113-028-0000 26-06-218-025-0000 26-06-218-025-0000 26-06-218-025-0000 26-06-321-038-0000 26-06-321-038-0000 26-06-321-038-0000 26-06-321-038-0000 26-06-321-038-0000 26-06-321-038-0000 26-06-321-038-0000 26-06-321-038-0000 26-06-413-038-0000 26-06-413-038-0000 26-06-413-039-0000 26-06-413-039-0000 26-06-413-039-0000 26-06-413-039-0000 26-06-413-039-0000 26-06-110-088-0000 26-06-110-1088-0000 26-06-224-031-0000 26-06-225-011-0000 26-06-225-011-0000 26-06-225-011-0000 26-06-225-011-0000 26-06-225-011-0000 26-06-225-011-0000 26-06-225-011-0000 26-06-225-011-0000 26-06-225-011-0000 26-06-225-011-0000 26-06-225-011-0000 26-06-225-011-0000 26-06-225-011-0000 26-06-225-011-0000 26-06-225-011-0000 26-06-225-011-0000 26-06-225-011-0000 26-06-130-00000 26-06-225-011-0000 | 9812 S EWING AVE 9370 S BRANDON AVE 12609 S EXCHANGE AVE 3320 E 88TH ST 2814 E 87TH ST 12814 E 87TH ST 13435 S BRANDON AVE 9547 S EWING AVE 9027 S BURLEY AVE 9025 S MACKINAW AVE 3046 S BUFFALO AVE 8800 S BUFFALO AVE 8800 S BUFFALO AVE 8801 S BUFFALO AVE 8838 S BUFFALO AVE 8838 S BUFFALO AVE 8838 S BUFFALO AVE 8838 S BUFFALO AVE 8931 S BUFFALO AVE 8901 S BUFFALO AVE 8911 S BUFFALO AVE 8910 S BUFFALO AVE 8921 S BUFFALO AVE 8935 S BALTIMORE AVE 8930 S BALTIMORE AVE 8930 S BALTIMORE AVE 9302 S SALTIMORE AVE 9318 S MACKINAW AVE 9118 S MACKINAW AVE 912 S BALTIMORE AVE 8912 S BALTIMORE AVE 8912 S BALTIMORE AVE 8912 S BUFFALO AVE 912 S S SUFFALO AVE 8912 S BUFFALO AVE 8912 S BUFFALO AVE 8912 S BUFFALO AVE 8912 S BUFFALO AVE 912 S S SUFFALO AVE 922 S SURLEY AVE 10226 S COMMERCIAL AVE 9288 S EWING AVE 10120 S COMMERCIAL AVE 9921 S EWING AVE 10260 S CARONDOLET AVE 8212 E 87TH ST 8739 S BUFFALO AVE 9040 S HOUSTON AVE 9040 S HOUSTON AVE 9000 S BALTIMORE AVE 3138 E 95TH ST 3332 E B 85TH ST 3332 E B 85TH ST | Owned by City | POS-2 RS-2 RS-2 RS-2 RS-2 RS-2 RS-3 RS-2 RT-4 C1-2 RS-3 RS-2 RT-4 RT-3.5 | 10 SOUTH CHICAGO 10 EAST SIDE 10 SOUTH CHICAGO | Unverified Partially Verified Verified Partially Verified Verified Unverified | 9/20/1969 - 11/30/1999 |
| 26-08-102-028-0000 26-06-119-028-0000 26-05-101-042-0000 21-31-422-037-0000 21-31-422-037-0000 21-31-422-039-0000 26-05-310-018-0000 26-05-310-018-0000 26-05-310-018-0000 26-05-110-008-0000 26-05-101-035-0000 26-05-102-038-0000 26-05-102-038-0000 26-05-102-038-0000 26-05-102-038-0000 26-05-103-017-0000 26-05-103-017-0000 26-05-103-017-0000 26-05-103-017-0000 26-05-103-017-0000 26-05-103-017-0000 26-05-103-017-0000 26-05-103-017-0000 26-05-103-017-0000 26-05-103-017-0000 26-06-218-02-0000 26-06-218-02-0000 26-06-218-02-0000 26-06-218-02-0000 26-06-312-04-0000 26-06-31-04-0000 26-06-31-04-0000 26-06-31-04-0000 26-06-413-03-0000 26-06-413-03-0000 26-06-413-03-0000 26-06-413-03-0000 26-06-413-03-0000 26-06-413-03-0000 26-06-413-03-0000 26-06-413-03-0000 26-06-413-03-0000 26-06-413-03-0000 26-06-413-03-0000 26-06-413-03-0000 26-06-413-03-0000 26-06-110-008-0000 26-06-128-01-010-0000 26-06-224-031-0000 26-06-224-031-0000 26-06-225-031-0000 26-06-211-0000 26-06-117-022-0000 26-05-110-035-0000 26-05-110-035-0000 26-05-110-035-0000 26-05-110-042-0000 26-05-110-042-0000 26-05-110-035-0000 26-05-110-035-0000 26-05-110-035-0000 26-05-110-035-0000 26-05-110-035-0000 | 9812 S EWING AVE 9370 S BRANDON AVE 12609 S EXCHANGE AVE 3320 E 88TH ST 2814 E 87TH ST 12814 E 87TH ST 13435 S BRANDON AVE 9547 S EWING AVE 9027 S BURLEY AVE 9025 S MACKINAW AVE 3304 E 88TH ST 8805 S BURLEY AVE 8800 S BUFFALO AVE 8805 S BUFFALO AVE 8836 S BUFFALO AVE 8838 S BUFFALO AVE 8838 S BUFFALO AVE 8838 S BUFFALO AVE 8838 S BUFFALO AVE 8931 S BUFFALO AVE 8901 S BUFFALO AVE 8901 S BUFFALO AVE 8901 S BUFFALO AVE 8911 S BUFFALO AVE 8913 S BALTIMORE AVE 8930 S BURLEY AVE 9118 S MACKINAW AVE 3130 E 92ND ST 8910 S BALTIMORE AVE 1312 E 1315T ST 9356 S AVENUE L 2956 E 127TH ST 3312 E 1315T ST 9356 S MUSKEGON AVE 8454 S BURLEY AVE 10120 S COMMERCIAL AVE 9888 S EWING AVE 10120 S COMMERCIAL AVE 9898 S EWING AVE 10120 S COMMERCIAL AVE 9891 S EVINING AVE 12600 S CARONDOLET AVE 2812 E 87TH ST 3348 E 9TH ST 3348 E 91ST ST | Owned by City | POS-2 RS-2 RS-2 RS-2 RS-2 RS-2 RS-3 RS-2 RT-4 RT-3.5 RS-3 RS-3 RT-3.5 RT-4 RT-4 RT-4 RT-4 RT-4 RT-4 RT-5 RT-4 RT-4 RT-4 RT-4 RT-4 RT-4 RT-4 RT-4 | 10 SOUTH CHICAGO 10 FAST SIDE 10 SOUTH DEERING 10 SOUTH DEERING 10 SOUTH CHICAGO | Unverified Partially Verified Verified Verified Unverified | 9/20/1969 - 11/30/1999 |
| 26-08-102-028-0000 26-05-101-042-0000 21-31-422-037-0000 21-31-422-039-0000 26-05-101-042-0000 21-31-422-039-0000 26-31-0018-0000 26-05-310-018-0000 26-05-310-018-0000 26-05-110-038-0000 26-05-110-038-0000 26-05-102-038-0000 26-05-102-038-0000 26-05-102-038-0000 26-05-103-038-0000 26-05-103-038-0000 26-05-103-038-0000 26-05-103-038-0000 26-05-103-038-0000 26-05-103-038-0000 26-05-103-038-0000 26-05-113-028-0000 26-05-113-028-0000 26-05-113-028-0000 26-05-113-028-0000 26-06-218-025-0000 26-06-218-025-0000 26-06-218-025-0000 26-06-321-038-0000 26-06-321-038-0000 26-06-321-038-0000 26-06-321-038-0000 26-06-321-038-0000 26-06-321-038-0000 26-06-321-038-0000 26-06-321-038-0000 26-06-413-038-0000 26-06-413-038-0000 26-06-413-039-0000 26-06-413-039-0000 26-06-413-039-0000 26-06-413-039-0000 26-06-413-039-0000 26-06-110-088-0000 26-06-110-1088-0000 26-06-224-031-0000 26-06-225-011-0000 26-06-225-011-0000 26-06-225-011-0000 26-06-225-011-0000 26-06-225-011-0000 26-06-225-011-0000 26-06-225-011-0000 26-06-225-011-0000 26-06-225-011-0000 26-06-225-011-0000 26-06-225-011-0000 26-06-225-011-0000 26-06-225-011-0000 26-06-225-011-0000 26-06-225-011-0000 26-06-225-011-0000 26-06-225-011-0000 26-06-130-00000 26-06-225-011-0000 | 9812 S EWING AVE 9370 S BRANDON AVE 12609 S EXCHANGE AVE 3320 E 88TH ST 2814 E 87TH ST 12814 E 87TH ST 13435 S BRANDON AVE 9547 S EWING AVE 9027 S BURLEY AVE 9025 S MACKINAW AVE 3046 S BUFFALO AVE 8800 S BUFFALO AVE 8800 S BUFFALO AVE 8801 S BUFFALO AVE 8838 S BUFFALO AVE 8838 S BUFFALO AVE 8838 S BUFFALO AVE 8838 S BUFFALO AVE 8931 S BUFFALO AVE 8901 S BUFFALO AVE 8911 S BUFFALO AVE 8910 S BUFFALO AVE 8921 S BUFFALO AVE 8935 S BALTIMORE AVE 8930 S BALTIMORE AVE 8930 S BALTIMORE AVE 9302 S SALTIMORE AVE 9318 S MACKINAW AVE 9118 S MACKINAW AVE 912 S BALTIMORE AVE 8912 S BALTIMORE AVE 8912 S BALTIMORE AVE 8912 S BUFFALO AVE 912 S S SUFFALO AVE 8912 S BUFFALO AVE 8912 S BUFFALO AVE 8912 S BUFFALO AVE 8912 S BUFFALO AVE 912 S S SUFFALO AVE 922 S SURLEY AVE 10226 S COMMERCIAL AVE 9288 S EWING AVE 10120 S COMMERCIAL AVE 9921 S EWING AVE 10260 S CARONDOLET AVE 8212 E 87TH ST 8739 S BUFFALO AVE 9040 S HOUSTON AVE 9040 S HOUSTON AVE 9000 S BALTIMORE AVE 3138 E 95TH ST 3332 E B 85TH ST 3332 E B 85TH ST | Owned by City | POS-2 RS-2 RS-2 RS-2 RS-2 RS-2 RS-3 RS-2 RT-4 C1-2 RS-3 RS-2 RT-4 RT-3.5 | 10 SOUTH CHICAGO 10 EAST SIDE 10 SOUTH CHICAGO | Unverified Partially Verified Verified Partially Verified Verified Unverified | 9/20/1969 - 11/30/1999 |
| 26-08-102-028-0000 26-06-119-028-0000 26-03-306-029-0000 26-05-101-042-0000 21-31-422-037-0000 21-31-422-037-0000 21-31-422-039-0000 26-05-310-018-0000 26-05-310-018-0000 26-05-110-008-0000 26-05-101-035-0000 26-05-102-038-0000 26-05-102-038-0000 26-05-102-038-0000 26-05-103-007-0000 26-05-103-007-0000 26-05-103-007-0000 26-05-103-007-0000 26-05-103-007-0000 26-05-103-007-0000 26-05-103-007-0000 26-05-103-007-0000 26-05-103-007-0000 26-05-103-007-0000 26-05-103-007-0000 26-05-113-002-0000 26-05-113-002-0000 26-05-113-002-0000 26-05-113-002-0000 26-06-218-002-0000 26-06-218-002-0000 26-06-218-002-0000 26-06-312-0000 26-06-312-00000 26-06-312-00000 26-06-413-00000 26-06-413-00000 26-06-413-000000 26-06-413-00000 26-06-413-00000 26-06-413-00000 26-06-413-000000 26-06-100000 26-06-100000 26-06-100000 26-06-100000 26-06-100000 26-06-110-00000 26-06-110-00000 26-06-110-00000 26-05-110-00000 26-05-110-00000 26-05-110-00000 26-05-110-00000 26-05-110-00000 26-05-110-00000 26-05-110-00000 26-05-110-00000 26-05-110-00000 26-05-110-000000 26-05-110-000000 26-05-110-000000 26-05-110-000000 26-05-110-000000 26-05-110-0000000 26-05-110-0000000000000000000000000000000 | 9812 S EWING AVE 9370 S BRANDON AVE 12609 S EXCHANGE AVE 3320 E 88TH ST 2814 E 87TH ST 12814 E 87TH ST 13815 S BRANDON AVE 9547 S EWING AVE 9027 S BURLEY AVE 9025 S MACKINAW AVE 3304 E 88TH ST 8804 S BURLEY AVE 8800 S BUFFALO AVE 8805 S BUFFALO AVE 8836 S BUFFALO AVE 8838 S BUFFALO AVE 8838 S BUFFALO AVE 8831 S BUFFALO AVE 8831 S BUFFALO AVE 8815 S BUFFALO AVE 8910 S BUFFALO AVE 8910 S BUFFALO AVE 8910 S BUFFALO AVE 118 S MACKINAW AVE 118 S BUFFALO AVE 118 S BUFFALO AVE 118 S S EVINIOR AVE 118 S S EVINIOR AVE 118 S S EVINIOR AVE 118 S S EWING AVE 118 S S BUFFALO AVE 118 S S BUFFALO AVE 118 S S S BUFFALO AVE 118 S S S BUFFALO AVE 118 S S S S S S S S S S S S S S S S S S | Owned by City | POS-2 RS-2 RS-2 RS-2 RS-2 RS-2 RS-3 RS-2 RT-4 RT-3.5 RS-3 RS-3 RT-3.5 RT-3.5 RT-3.5 RT-3.5 RT-3.5 RT-3.5 RT-3.5 RT-4 RT-4 RT-4 RT-4 RT-4 RT-4 RT-4 RT-4 | 10 SOUTH CHICAGO 10 FAST SIDE 10 SOUTH DEERING 10 SOUTH CHICAGO | Unverified Partially Verified Verified Verified Verified Unverified | 9/20/1969 - 11/30/1999 |
| 26-08-102-028-0000 26-05-101-042-0000 21-31-422-037-0000 21-31-422-037-0000 21-31-422-039-0000 26-05-310-018-0000 26-05-310-018-0000 26-05-310-018-0000 26-05-110-008-0000 26-05-102-018-0000 26-05-102-018-0000 26-05-102-018-0000 26-05-102-038-0000 26-05-102-038-0000 26-05-102-038-0000 26-05-103-0000 26-05-103-0000 26-05-103-0000 26-05-103-0000 26-05-103-0000 26-05-103-0000 26-05-103-0000 26-05-103-0000 26-05-103-0000 26-05-113-028-0000 26-05-113-028-0000 26-06-218-025-0000 26-06-218-025-0000 26-06-218-025-0000 26-06-321-036-0000 26-06-321-036-0000 26-06-321-036-0000 26-06-321-036-0000 26-06-313-0000 26-06-313-0000 26-06-313-0000 26-06-313-0000 26-06-313-0000 26-06-313-0000 26-06-313-0000 26-06-113-028-0000 26-06-113-028-0000 26-06-113-028-0000 26-06-113-028-0000 26-05-110-048-0000 26-05-110-048-0000 26-05-110-110-0000 26-05-110-110-00000 26-05-110-015-00000 26-05-110-015-00000 26-05-110-015-00000 26-05-110-015-00000 26-05-110-015-00000 26-05-110-015-00000 26-05-110-015-00000 26-05-110-015-00000 26-05-110-015-00000 26-05-110-015-00000 26-05-110-015-00000 26-05-110-015-00000 26-05-110-015-00000 26-05-110-015-00000 26-05-110-015-00000 26-05-110-015-00000 26-05-110-015-00000 26-05-110-015-00000 26-05-110-015-00000 26-05-110-015-00000 26-05-110-015-00000 26-05-110-015-00000 26-05-110-015-00000 26-05-110-015-00000 26-05-110-015-00000 26-05-110-015-00000 26-05-110-015-00000 26-05-110-015-00000 26-05-110-015-00000 26-05-110-015-00000 26-05-110-015-00000 26-05-110-015-00000 26-05-110-015-00000 26-05-110-015-00000 26-05-110-015-00000 26-05-110-015-00000 26-05-110-015-00000 26-05-110-015-00000 26-05-110-015-00000 26-05-110-015-00000 26-05-110-015-00000 26-05-110-015-00000 26-05-110-015-00000 26-05-110-015-00000 26-05-110-015-00000 26-05-110-015-00000 | 9812 S EWING AVE 9370 S BRANDON AVE 12609 S EXCHANGE AVE 3320 E 88TH ST 2814 E 87TH ST 12814 E 87TH ST 12814 S STH ST 12814 S STH ST 12814 S STH ST 13435 S BRANDON AVE 9547 S EWING AVE 9027 S BURLEY AVE 9025 S MACKINAW AVE 3304 E 88TH ST 8845 S BURLEY AVE 8800 S BUFFALO AVE 8800 S BUFFALO AVE 8801 S BUFFALO AVE 8838 S BUFFALO AVE 8838 S BUFFALO AVE 8838 S BUFFALO AVE 8931 S BUFFALO AVE 8901 S BUFFALO AVE 8901 S BUFFALO AVE 8901 S BUFFALO AVE 8931 S BUFFALO AVE 9332 S BALTIMORE AVE 9312 S BALTIMORE AVE 10256 E 127TH ST 3312 E 131ST ST 3356 S MUSKEGON AVE 4845 S BURLEY AVE 10120 S COMMERCIAL AVE 9821 S BURLEY AVE 10120 S COMMERCIAL AVE 9821 S EWING AVE 10260 S COMMERCIAL AVE 9921 S EWING AVE 1020 S CARONDOLET AVE 2812 E 87TH ST 8739 S BUFFALO AVE 9040 S HOUSTON AVE 9040 S HOUSTON AVE 9040 S HOUSTON AVE 9138 E 95TH ST 3348 E 91ST ST 3348 E 91ST ST 3316 E 8BITH ST 8816 S BUFFALO AVE 840 S BUFFALO AVE 840 S BUFFALO AVE 840 S BUFFALO AVE | Owned by City Ow | POS-2 RS-2 RS-2 RS-2 RS-2 RS-2 RS-3 RS-2 RT-4 C1-2 RS-3 RS-2 RT-4 RT-3.5 RT-4 RM-5 RT-4 RM-5 RS-2 RT-4 RM-5 RS-2 RT-4 RT-4 RT-4 RS-2 RS-2 RS-2 RS-2 RS-2 RS-2 RS-2 RS-2 | 10 SOUTH CHICAGO 10 EAST SIDE 10 SOUTH DEERING 10 SOUTH DEERING 10 SOUTH CHICAGO | Unverified Partially Verified Verified Verified Unverified | 9/20/1969 - 11/30/1999 |

| 20.000 10.000 10.0000 10.00000 10.00000 10.00000 10.00000 10.00000 10.00000 10.000000 10.000000 10.000000 10.000000 10.000000 10.000000 10.000000 10.000000 10.000000 10.000000 10.000000 10.000000 10.000000 10.0000000 10.0000000 10.0000000 10.0000000 10.0000000 10.0000000 10.00000000 10.00000000 10.00000000 10.000000000 10.000000000 10.000000000 10.000000000 10.0000000000 | | | | | | | |
|----------------------------------------------------------------------------------------------------------------------------------------------------------------------------------------------------------------------------------------------------------------------------------------------------------------------------------------------------------------------------------------------------------------------------------------------------------------------------------------------------------------------------------------------------------------------------------------------------------------------------------------------------------------------------------------------------------------------------------------------------------------------------------------------------------------------------------------------------------------------------------------------------------------------------------------------------------------------------------------------------------------------------------------------------------------------------------------------------------------------------------------------------------------------------------------------------------------------------------------------------------------------------------------------------------------------------------------------------------------------------------------------------------------------------------------------------------------------------------------------------------------------------------------------------------------------------------------------------------------------------------------------------------------------------------------------------------------------------------------------------------------------------------------------------------------------------------------------------------------------------------------------------------------------------------------------------------------------------------------------------------------------------------------------------------------------------------------------------------------------------------------------------------------------------------------------------------------------------------------------------------------------------------------------------------------------------------------------------------------------------------------------|--------------------|----------------------|-----------------|--------|------------------|--------------------|--------------|
| March Marc | | | | | | | |
| 2009-2019-2019-2019-2019-2019-2019-2019- | | | | | | | - |
| 1.1.2.1.0.0.0.0.0.0.0.0.0.0.0.0.0.0.0.0. | | | | | | | - |
| 12.25 12.25 12.25 12.25 12.25 12.25 12.25 12.25 12.25 12.25 12.25 12.25 12.25 12.25 12.25 12.25 12.25 12.25 12.25 12.25 12.25 12.25 12.25 12.25 12.25 12.25 12.25 12.25 12.25 12.25 12.25 12.25 12.25 12.25 12.25 12.25 12.25 12.25 12.25 12.25 12.25 12.25 12.25 12.25 12.25 12.25 12.25 12.25 12.25 12.25 12.25 12.25 12.25 12.25 12.25 12.25 12.25 12.25 12.25 12.25 12.25 12.25 12.25 12.25 12.25 12.25 12.25 12.25 12.25 12.25 12.25 12.25 12.25 12.25 12.25 12.25 12.25 12.25 12.25 12.25 12.25 12.25 12.25 12.25 12.25 12.25 12.25 12.25 12.25 12.25 12.25 12.25 12.25 12.25 12.25 12.25 12.25 12.25 12.25 12.25 12.25 12.25 12.25 12.25 12.25 12.25 12.25 12.25 12.25 12.25 12.25 12.25 12.25 12.25 12.25 12.25 12.25 12.25 12.25 12.25 12.25 12.25 12.25 12.25 12.25 12.25 12.25 12.25 12.25 12.25 12.25 12.25 12.25 12.25 12.25 12.25 12.25 12.25 12.25 12.25 12.25 12.25 12.25 12.25 12.25 12.25 12.25 12.25 12.25 12.25 12.25 12.25 12.25 12.25 12.25 12.25 12.25 12.25 12.25 12.25 12.25 12.25 12.25 12.25 12.25 12.25 12.25 12.25 12.25 12.25 12.25 12.25 12.25 12.25 12.25 12.25 12.25 12.25 12.25 12.25 12.25 12.25 12.25 12.25 12.25 12.25 12.25 12.25 12.25 12.25 12.25 12.25 12.25 12.25 12.25 12.25 12.25 12.25 12.25 12.25 12.25 12.25 12.25 12.25 12.25 12.25 12.25 12.25 12.25 12.25 12.25 12.25 12.25 12.25 12.25 12.25 12.25 12.25 12.25 12.25 12.25 12.25 12.25 12.25 12.25 12.25 12.25 12.25 12.25 12.25 12.25 12.25 12.25 12.25 12.25 12.25 12.25 12.25 12.25 12.25 12.25 12.25 12.25 12.25 12.25 12.25 12.25 12.25 12.25 12.25 12.25 12.25 12.25 12.25 12.25 12.2 | | | | | | | |
| 13.1.1.1.1.1.1.1.1.1.1.1.1.1.1.1.1.1.1. | | | | | | | |
| 2.5-31 MEMBERGEROON 1975 MEMBERGEROON 19 | | | | | | | = = |
| 200.000 200.000 200.000 200.000 200.000 200.000 200.000 200.000 200.000 200.000 200.000 200.000 200.000 200.000 200.000 200.000 200.000 200.000 200.000 200.000 200.000 200.000 200.000 200.000 200.000 200.000 200.000 200.000 200.000 200.000 200.000 200.000 200.000 200.000 200.000 200.000 200.000 200.000 200.000 200.000 200.000 200.000 200.000 200.000 200.000 200.000 200.000 200.000 200.000 200.000 200.000 200.000 200.000 200.000 200.000 200.000 200.000 200.000 200.000 200.000 200.000 200.000 200.000 200.000 200.000 200.000 200.000 200.000 200.000 200.000 200.000 200.000 200.000 200.000 200.000 200.000 200.000 200.000 200.000 200.000 200.000 200.000 200.000 200.000 200.000 200.000 200.000 200.000 200.000 200.000 200.000 200.000 200.000 200.000 200.000 200.000 200.000 200.000 200.000 200.000 200.000 200.000 200.000 200.000 200.000 200.000 200.000 200.000 200.000 200.000 200.000 200.000 200.000 200.000 200.000 200.000 200.000 200.000 200.000 200.000 200.000 200.000 200.000 200.000 200.000 200.000 200.000 200.000 200.000 200.000 200.000 200.000 200.000 200.000 200.000 200.000 200.000 200.000 200.000 200.000 200.000 200.000 200.000 200.000 200.000 200.000 200.000 200.000 200.000 200.000 200.000 200.000 200.000 200.000 200.000 200.000 200.000 200.000 200.000 200.000 200.000 200.000 200.000 200.000 200.000 200.000 200.000 200.000 200.000 200.000 200.000 200.000 200.000 200.000 200.000 200.000 200.000 200.000 200.000 200.000 200.000 200.000 200.000 200.000 200.000 200.000 200.000 200.000 200.000 200.000 200.000 200.000 200.000 200.000 200.000 200.000 200.000 200.000 200.0000 200.0000 200.0000 200.0000 200.0000 200.0000 | | | | | | | |
| 20 20 20 20 20 20 20 20 | | | | | | | 12/17/1969 - |
| 260-072-07-000000 | 26-05-105-011-0000 | 8927 S BUFFALO AVE | | RT-3.5 | 10 SOUTH CHICAGO | Verified | 6/19/2002 - |
| 266-57-257-2500 2005 SIGNITUDO ACT Control Cyf. C.1 10 SURT (CLINCO) Lowering C.1 | 21-31-408-038-0000 | 8409 S BAKER AVE | Owned by City - | RT-4A | 10 SOUTH CHICAGO | Unverified | = = |
| 265-1106-15000 | 26-06-225-014-0000 | | Owned by City - | | 10 SOUTH CHICAGO | Unverified | - |
| 260-01-000-0000 2013 SURLY NOT 2014 2014 2014 2014 2014 2014 2014 2014 2014 2014 2014 2014 2014 2014 2014 2014 2014 2014 2014 2014 2014 2014 2014 2014 2014 2014 2014 2014 2014 2014 2014 2014 2014 2014 2014 2014 2014 2014 2014 2014 2014 2014 2014 2014 2014 2014 2014 2014 2014 2014 2014 2014 2014 2014 2014 2014 2014 2014 2014 2014 2014 2014 2014 2014 2014 2014 2014 2014 2014 2014 2014 2014 2014 2014 2014 2014 2014 2014 2014 2014 2014 2014 2014 2014 2014 2014 2014 2014 2014 2014 2014 2014 2014 2014 2014 2014 2014 2014 2014 2014 2014 2014 2014 2014 2014 2014 2014 2014 2014 2014 2014 2014 2014 2014 2014 2014 2014 2014 2014 2014 2014 2014 2014 2014 2014 2014 2014 2014 2014 2014 2014 2014 2014 2014 2014 2014 2014 2014 2014 2014 2014 2014 2014 2014 2014 2014 2014 2014 2014 2014 2014 2014 2014 2014 2014 2014 2014 2014 2014 2014 2014 2014 2014 2014 2014 2014 2014 2014 2014 2014 2014 2014 2014 2014 2014 2014 2014 2014 2014 2014 2014 2014 2014 2014 2014 2014 2014 2014 2014 2014 2014 2014 2014 2014 2014 2014 2014 2014 2014 2014 2014 2014 2014 2014 2014 2014 2014 2014 2014 2014 2014 2014 2014 2014 2014 2014 2014 2014 2014 2014 2014 2014 2014 2014 2014 2014 2014 2014 2014 2014 2014 2014 2014 2014 2014 2014 2014 2014 2014 2014 2014 2014 2014 2014 2014 2014 2014 2014 2014 2014 2014 2014 2014 2014 2014 2014 2014 2014 2014 2014 2014 2014 2014 2014 2014 2014 2014 2014 2014 2014 2014 2014 2014 2014 2014 2014 2014 2014 2014 2014 2014 2014 2014 2014 2014 2014 2014 | 26-06-225-015-0000 | 9010 S BALTIMORE AVE | Owned by City - | RT-4 | 10 SOUTH CHICAGO | | |
| 26-05-08-08-08-08-08-08-08-08-08-08-08-08-08- | | | | | | | = = |
| 26-5-08-5-08-000 PR S S S S S S S S S | | | | | | | - |
| 25-09-09-09-09-09-09-09-09-09-09-09-09-09- | | | | | | | - |
| 25-51-25-77-2000 200-51 201-71 201-71 201-71 201-71 201-71 201-71 201-71 201-71 201-71 201-71 201-71 201-71 201-71 201-71 201-71 201-71 201-71 201-71 201-71 201-71 201-71 201-71 201-71 201-71 201-71 201-71 201-71 201-71 201-71 201-71 201-71 201-71 201-71 201-71 201-71 201-71 201-71 201-71 201-71 201-71 201-71 201-71 201-71 201-71 201-71 201-71 201-71 201-71 201-71 201-71 201-71 201-71 201-71 201-71 201-71 201-71 201-71 201-71 201-71 201-71 201-71 201-71 201-71 201-71 201-71 201-71 201-71 201-71 201-71 201-71 201-71 201-71 201-71 201-71 201-71 201-71 201-71 201-71 201-71 201-71 201-71 201-71 201-71 201-71 201-71 201-71 201-71 201-71 201-71 201-71 201-71 201-71 201-71 201-71 201-71 201-71 201-71 201-71 201-71 201-71 201-71 201-71 201-71 201-71 201-71 201-71 201-71 201-71 201-71 201-71 201-71 201-71 201-71 201-71 201-71 201-71 201-71 201-71 201-71 201-71 201-71 201-71 201-71 201-71 201-71 201-71 201-71 201-71 201-71 201-71 201-71 201-71 201-71 201-71 201-71 201-71 201-71 201-71 201-71 201-71 201-71 201-71 201-71 201-71 201-71 201-71 201-71 201-71 201-71 201-71 201-71 201-71 201-71 201-71 201-71 201-71 201-71 201-71 201-71 201-71 201-71 201-71 201-71 201-71 201-71 201-71 201-71 201-71 201-71 201-71 201-71 201-71 201-71 201-71 201-71 201-71 201-71 201-71 201-71 201-71 201-71 201-71 201-71 201-71 201-71 201-71 201-71 201-71 201-71 201-71 201-71 201-71 201-71 201-71 201-71 201-71 201-71 201-71 201-71 201-71 201-71 201-71 201-71 201-71 201-71 201-71 201-71 201-71 201-71 201-71 201-71 201-71 201-71 201-71 201-71 201-71 201-71 201-71 201-71 201-71 201-71 201-71 201-71 201-71 | | | | | | | |
| 26-59-28-28-2000 2015 2017 2017 2017 2017 2017 2017 2017 2017 2017 2017 2017 2017 2017 2017 2017 2017 2017 2017 2017 2017 2017 2017 2017 2017 2017 2017 2017 2017 2017 2017 2017 2017 2017 2017 2017 2017 2017 2017 2017 2017 2017 2017 2017 2017 2017 2017 2017 2017 2017 2017 2017 2017 2017 2017 2017 2017 2017 2017 2017 2017 2017 2017 2017 2017 2017 2017 2017 2017 2017 2017 2017 2017 2017 2017 2017 2017 2017 2017 2017 2017 2017 2017 2017 2017 2017 2017 2017 2017 2017 2017 2017 2017 2017 2017 2017 2017 2017 2017 2017 2017 2017 2017 2017 2017 2017 2017 2017 2017 2017 2017 2017 2017 2017 2017 2017 2017 2017 2017 2017 2017 2017 2017 2017 2017 2017 2017 2017 2017 2017 2017 2017 2017 2017 2017 2017 2017 2017 2017 2017 2017 2017 2017 2017 2017 2017 2017 2017 2017 2017 2017 2017 2017 2017 2017 2017 2017 2017 2017 2017 2017 2017 2017 2017 2017 2017 2017 2017 2017 2017 2017 2017 2017 2017 2017 2017 2017 2017 2017 2017 2017 2017 2017 2017 2017 2017 2017 2017 2017 2017 2017 2017 2017 2017 2017 2017 2017 2017 2017 2017 2017 2017 2017 2017 2017 2017 2017 2017 2017 2017 2017 2017 2017 2017 2017 2017 2017 2017 2017 2017 2017 2017 2017 2017 2017 2017 2017 2017 2017 2017 2017 2017 2017 2017 2017 2017 2017 2017 2017 2017 2017 2017 2017 2017 2017 2017 2017 2017 2017 2017 2017 2017 2017 2017 2017 2017 2017 2017 2017 2017 2017 2017 2017 2017 2017 2017 2017 2017 2017 2017 2017 2017 2017 2017 2017 2017 2017 2017 2017 2017 2017 2017 2017 2017 2017 2017 2017 2017 2017 20 | | | | | | | - |
| 26-05-05-05-05-05-05-05-05-05-05-05-05-05- | | | | | | | - |
| Tell | | | | | | | |
| 26-01-11-12-10-12-10-12-10-12-10-12-10-12-10-12-10-12-10-12-10-12-10-12-10-12-10-12-10-12-10-12-10-12-10-12-10-12-10-12-10-12-10-12-10-12-10-12-10-12-10-12-10-12-10-12-10-12-10-12-10-12-10-12-10-12-10-12-10-12-10-12-10-12-10-12-10-12-10-12-10-12-10-12-10-12-10-12-10-12-10-12-10-12-10-12-10-12-10-12-10-12-10-12-10-12-10-12-10-12-10-12-10-12-10-12-10-12-10-12-10-12-10-12-10-12-10-12-10-12-10-12-10-12-10-12-10-12-10-12-10-12-10-12-10-12-10-12-10-12-10-12-10-12-10-12-10-12-10-12-10-12-10-12-10-12-10-12-10-12-10-12-10-12-10-12-10-12-10-12-10-12-10-12-10-12-10-12-10-12-10-12-10-12-10-12-10-12-10-12-10-12-10-12-10-12-10-12-10-12-10-12-10-12-10-12-10-12-10-12-10-12-10-12-10-12-10-12-10-12-10-12-10-12-10-12-10-12-10-12-10-12-10-12-10-12-10-12-10-12-10-12-10-12-10-12-10-12-10-12-10-12-10-12-10-12-10-12-10-12-10-12-10-12-10-12-10-12-10-12-10-12-10-12-10-12-10-12-10-12-10-12-10-12-10-12-10-12-10-12-10-12-10-12-10-12-10-12-10-12-10-12-10-12-10-12-10-12-10-12-10-12-10-12-10-12-10-12-10-12-10-12-10-12-10-12-10-12-10-12-10-12-10-12-10-12-10-12-10-12-10-12-10-12-10-12-10-12-10-12-10-12-10-12-10-12-10-12-10-12-10-12-10-12-10-12-10-12-10-12-10-12-10-12-10-12-10-12-10-12-10-12-10-12-10-12-10-12-10-12-10-12-10-12-10-12-10-12-10-12-10-12-10-12-10-12-10-12-10-12-10-12-10-12-10-12-10-12-10-12-10-12-10-12-10-12-10-12-10-12-10-12-10-12-10-12-10-12-10-12-10-12-10-12-10-12-10-12-10-12-10-12-10-12-10-12-10-12-10-12-10-12-10-12-10-12-10-12-10-12-10-12-10-12-10-12-10-12-10-12-10-12-10-12-10-12-10-12-10-12-10-12-10-12-10-12-10-12-10-12-10-12-10-12-10-12-10-12-10-12-10-12-10-12-10-12-10-12-10-12-10-12-10-12-10-12-10-12-10-12-10-12-10-12-10-12-10-12-10-12-10-12-10-12-10-12-10-12-10-12-10-12-10-12-10-12-10-12-10-12-10-12-10-12-10-12-10-12-10-12-10-12-10-12-10-12-10-12-10-12-10-12-10-12-10-12-10-12-10-12-10-12-10-12-10-12-10-12-10-12-10-12-10-12-10-12-10-12-10-12-10-12-10-12-10-12-10-12-10-12-10-12-10-12-10-12-10-12-10-12-10-12-10-12-10-12-10-12-10-12-10-12-10-12-10-12-10-12-10-12-10-12-10-12-10-12-10-12-10-12-10-12-10-12-10-12-10-12-10-12-10-1 | | | | | | | = = |
| 26-05-18-20-20-20-00 889-5 SEPTIAO ONT | | | | | | | |
| 26.5 BLIED 26.5 SATSWEEL Owned by City 16.5 10 SATS DEC Washington 1.0054 SATSWEEL Owned by City 16.5 10 SATS DEC Washington 2.0054 SATSWEEL Owned by City 16.5 10 SATS DEC Washington 2.0054 SATSWEEL Owned by City 16.5 10 SATS DEC Washington 2.0054 SATSWEEL Owned by City 16.5 10 SATS DEC Washington 2.0054 SATSWEEL Owned by City 16.5 10 SATS DEC Washington 2.0054 SATSWEEL Owned by City 16.5 10 SATS DEC Washington 2.0054 SATSWEEL Owned by City 16.5 10 SATS DEC Washington 2.0054 SATSWEEL Owned by City 16.5 10 SATS DEC Washington 2.0054 SATSWEEL Owned by City 16.5 10 SATS DEC Washington 2.0054 SATSWEEL Owned by City 16.5 10 SATS DEC Washington 2.0054 SATSWEEL Owned by City 16.5 10 SATS DEC Washington 2.0054 SATSWEEL Owned by City 16.5 10 SATS DEC Washington 2.0054 SATSWEEL Owned by City 16.5 10 SATS DEC Washington 2.0054 SATSWEEL Owned by City 16.5 10 SATS DEC Washington 2.0054 SATSWEEL Owned by City 16.5 10 SATS DEC Washington 2.0054 SATSWEEL Owned by City 16.5 10 SATS DEC Washington 2.0054 SATSWEEL Owned by City 16.5 10 SATS DEC Washington 2.0054 SATSWEEL Owned by City 16.5 10 SATS DEC Washington 2.0054 SATSWEEL Owned by City 16.5 10 SATSWEEL Owned by City 16.5 | | | | | | | |
| 20-09-12-9-9-1-9-9-9-9-9-9-9-9-9-9-9-9-9-9-9 | 26-06-211-004-0000 | 8809 S HOUSTON AVE | Owned by City - | RS-3 | 10 SOUTH CHICAGO | Unverified | = = |
| 26.813-27.05-2000 2015 S. CAMMEN M | 26-05-308-031-0000 | 9542 S AVENUE L | Owned by City - | RS-3 | 10 EAST SIDE | Unverified | - |
| 28 88 18 67 1 5000 120 120 120 120 120 120 120 120 120 | 26-08-328-044-0000 | 10558 S AVENUE L | Owned by City - | POS-2 | | | - |
| 25-31-25-200-0000 1931 SEMINON AVE Owned by Crip 8-3 10 SEMINONICAL Unwerlinding | | 10510 S AVENUE M | Owned by City - | RS-3 | 10 EAST SIDE | Verified | 4/1/2008 - |
| 2.93.2 000.00 | | | | | | | - |
| 2-05-11-25-00-000 1931 5 (1940) 2-10-25 2-10-25 (1940) 2-10-25 (1940) 2-10-25 (1940) 2-10-25 (1940) 2-10-25 (1940) 2-10-25 (1940) 2-10-25 (1940) 2-10-25 (1940) 2-10-25 (1940) 2-10-25 (1940) 2-10-25 (1940) 2-10-25 (1940) 2-10-25 (1940) 2-10-25 (1940) 2-10-25 (1940) 2-10-25 (1940) 2-10-25 (1940) 2-10-25 (1940) 2-10-25 (1940) 2-10-25 (1940) 2-10-25 (1940) 2-10-25 (1940) 2-10-25 (1940) 2-10-25 (1940) 2-10-25 (1940) 2-10-25 (1940) 2-10-25 (1940) 2-10-25 (1940) 2-10-25 (1940) 2-10-25 (1940) 2-10-25 (1940) 2-10-25 (1940) 2-10-25 (1940) 2-10-25 (1940) 2-10-25 (1940) 2-10-25 (1940) 2-10-25 (1940) 2-10-25 (1940) 2-10-25 (1940) 2-10-25 (1940) 2-10-25 (1940) 2-10-25 (1940) 2-10-25 (1940) 2-10-25 (1940) 2-10-25 (1940) 2-10-25 (1940) 2-10-25 (1940) 2-10-25 (1940) 2-10-25 (1940) 2-10-25 (1940) 2-10-25 (1940) 2-10-25 (1940) 2-10-25 (1940) 2-10-25 (1940) 2-10-25 (1940) 2-10-25 (1940) 2-10-25 (1940) 2-10-25 (1940) 2-10-25 (1940) 2-10-25 (1940) 2-10-25 (1940) 2-10-25 (1940) 2-10-25 (1940) 2-10-25 (1940) 2-10-25 (1940) 2-10-25 (1940) 2-10-25 (1940) 2-10-25 (1940) 2-10-25 (1940) 2-10-25 (1940) 2-10-25 (1940) 2-10-25 (1940) 2-10-25 (1940) 2-10-25 (1940) 2-10-25 (1940) 2-10-25 (1940) 2-10-25 (1940) 2-10-25 (1940) 2-10-25 (1940) 2-10-25 (1940) 2-10-25 (1940) 2-10-25 (1940) 2-10-25 (1940) 2-10-25 (1940) 2-10-25 (1940) 2-10-25 (1940) 2-10-25 (1940) 2-10-25 (1940) 2-10-25 (1940) 2-10-25 (1940) 2-10-25 (1940) 2-10-25 (1940) 2-10-25 (1940) 2-10-25 (1940) 2-10-25 (1940) 2-10-25 (1940) 2-10-25 (1940) 2-10-25 (1940) 2-10-25 (1940) 2-10-25 (1940) 2-10-25 (1940) 2-10-25 (1940) 2-10-25 (1940) 2-10-25 (1940) 2-10-25 (1940) 2-10-25 (1940) 2-10-25 (1940) 2-10-25 (1940) 2-10-25 (1940) 2-10-25 (1940) 2-10-25 (1940) 2-10-25 (1940) 2-10-25 (1940) 2-10-25 (1940) 2-10-25 (1940) 2-10-25 (1940) 2-10-25 (1940) 2-10-25 (| | | | | | | |
| \$2-00-100-000 \$98.15 SEMINOUNE OF CONTROL OF CONTRO | | | | | | | - |
| 2.3-13-205-0000 BB13 SANTANDE AVE Owned by City S-3 30 SOUTH COLORDO Unwerfield | | | | | | | |
| 28-13-20-00-0000 BB15 SUMMAYE Owned by City R5-3 to SOUTH DEFINISH Unwerfield | | | | | | | - |
| \$6.00 \$1.00 \$1.00 \$1.00 \$1.00 \$1.00 \$1.00 \$1.00 \$1.00 \$1.00 \$1.00 \$1.00 \$1.00 \$1.00 \$1.00 \$1.00 \$1.00 \$1.00 \$1.00 \$1.00 \$1.00 \$1.00 \$1.00 \$1.00 \$1.00 \$1.00 \$1.00 \$1.00 \$1.00 \$1.00 \$1.00 \$1.00 \$1.00 \$1.00 \$1.00 \$1.00 \$1.00 \$1.00 \$1.00 \$1.00 \$1.00 \$1.00 \$1.00 \$1.00 \$1.00 \$1.00 \$1.00 \$1.00 \$1.00 \$1.00 \$1.00 \$1.00 \$1.00 \$1.00 \$1.00 \$1.00 \$1.00 \$1.00 \$1.00 \$1.00 \$1.00 \$1.00 \$1.00 \$1.00 \$1.00 \$1.00 \$1.00 \$1.00 \$1.00 \$1.00 \$1.00 \$1.00 \$1.00 \$1.00 \$1.00 \$1.00 \$1.00 \$1.00 \$1.00 \$1.00 \$1.00 \$1.00 \$1.00 \$1.00 \$1.00 \$1.00 \$1.00 \$1.00 \$1.00 \$1.00 \$1.00 \$1.00 \$1.00 \$1.00 \$1.00 \$1.00 \$1.00 \$1.00 \$1.00 \$1.00 \$1.00 \$1.00 \$1.00 \$1.00 \$1.00 \$1.00 \$1.00 \$1.00 \$1.00 \$1.00 \$1.00 \$1.00 \$1.00 \$1.00 \$1.00 \$1.00 \$1.00 \$1.00 \$1.00 \$1.00 \$1.00 \$1.00 \$1.00 \$1.00 \$1.00 \$1.00 \$1.00 \$1.00 \$1.00 \$1.00 \$1.00 \$1.00 \$1.00 \$1.00 \$1.00 \$1.00 \$1.00 \$1.00 \$1.00 \$1.00 \$1.00 \$1.00 \$1.00 \$1.00 \$1.00 \$1.00 \$1.00 \$1.00 \$1.00 \$1.00 \$1.00 \$1.00 \$1.00 \$1.00 \$1.00 \$1.00 \$1.00 \$1.00 \$1.00 \$1.00 \$1.00 \$1.00 \$1.00 \$1.00 \$1.00 \$1.00 \$1.00 \$1.00 \$1.00 \$1.00 \$1.00 \$1.00 \$1.00 \$1.00 \$1.00 \$1.00 \$1.00 \$1.00 \$1.00 \$1.00 \$1.00 \$1.00 \$1.00 \$1.00 \$1.00 \$1.00 \$1.00 \$1.00 \$1.00 \$1.00 \$1.00 \$1.00 \$1.00 \$1.00 \$1.00 \$1.00 \$1.00 \$1.00 \$1.00 \$1.00 \$1.00 \$1.00 \$1.00 \$1.00 \$1.00 \$1.00 \$1.00 \$1.00 \$1.00 \$1.00 \$1.00 \$1.00 \$1.00 \$1.00 \$1.00 \$1.00 \$1.00 \$1.00 \$1.00 \$1.00 \$1.00 \$1.00 \$1.00 \$1.00 \$1.00 \$1.00 \$1.00 \$1.00 \$1.00 \$1.00 \$1.00 \$1.00 \$1.00 \$1.00 \$1.00 \$1.00 \$1.00 \$1.00 \$1.00 \$1.00 \$1.00 \$1.00 \$1.00 \$1.00 \$1.00 \$1.00 \$1.00 \$1.00 \$1.00 \$1.00 \$1.00 \$1.00 \$1.00 \$1.00 \$1.00 \$1.0 | | | | | | | - |
| \$1.00.00 \$1.00.00 \$1.00.00 \$1.00.00 \$1.00.00 \$1.00.00 \$1.00.00 \$1.00.00 \$1.00.00 \$1.00.00 \$1.00.00 \$1.00.00 \$1.00.00 \$1.00.00 \$1.00.00 \$1.00.00 \$1.00.00 \$1.00.00 \$1.00.00 \$1.00.00 \$1.00.00 \$1.00.00 \$1.00.00 \$1.00.00 \$1.00.00 \$1.00.00 \$1.00.00 \$1.00.00 \$1.00.00 \$1.00.00 \$1.00.00 \$1.00.00 \$1.00.00 \$1.00.00 \$1.00.00 \$1.00.00 \$1.00.00 \$1.00.00 \$1.00.00 \$1.00.00 \$1.00.00 \$1.00.00 \$1.00.00 \$1.00.00 \$1.00.00 \$1.00.00 \$1.00.00 \$1.00.00 \$1.00.00 \$1.00.00 \$1.00.00 \$1.00.00 \$1.00.00 \$1.00.00 \$1.00.00 \$1.00.00 \$1.00.00 \$1.00.00 \$1.00.00 \$1.00.00 \$1.00.00 \$1.00.00 \$1.00.00 \$1.00.00 \$1.00.00 \$1.00.00 \$1.00.00 \$1.00.00 \$1.00.00 \$1.00.00 \$1.00.00 \$1.00.00 \$1.00.00 \$1.00.00 \$1.00.00 \$1.00.00 \$1.00.00 \$1.00.00 \$1.00.00 \$1.00.00 \$1.00.00 \$1.00.00 \$1.00.00 \$1.00.00 \$1.00.00 \$1.00.00 \$1.00.00 \$1.00.00 \$1.00.00 \$1.00.00 \$1.00.00 \$1.00.00 \$1.00.00 \$1.00.00 \$1.00.00 \$1.00.00 \$1.00.00 \$1.00.00 \$1.00.00 \$1.00.00 \$1.00.00 \$1.00.00 \$1.00.00 \$1.00.00 \$1.00.00 \$1.00.00 \$1.00.00 \$1.00.00 \$1.00.00 \$1.00.00 \$1.00.00 \$1.00.00 \$1.00.00 \$1.00.00 \$1.00.00 \$1.00.00 \$1.00.00 \$1.00.00 \$1.00.00 \$1.00.00 \$1.00.00 \$1.00.00 \$1.00.00 \$1.00.00 \$1.00.00 \$1.00.00 \$1.00.00 \$1.00.00 \$1.00.00 \$1.00.00 \$1.00.00 \$1.00.00 \$1.00.00 \$1.00.00 \$1.00.00 \$1.00.00 \$1.00.00 \$1.00.00 \$1.00.00 \$1.00.00 \$1.00.00 \$1.00.00 \$1.00.00 \$1.00.00 \$1.00.00 \$1.00.00 \$1.00.00 \$1.00.00 \$1.00.00 \$1.00.00 \$1.00.00 \$1.00.00 \$1.00.00 \$1.00.00 \$1.00.00 \$1.00.00 \$1.00.00 \$1.00.00 \$1.00.00 \$1.00.00 \$1.00.00 \$1.00.00 \$1.00.00 \$1.00.00 \$1.00.00 \$1.00.00 \$1.00.00 \$1.00.00 \$1.00.00 \$1.00.00 \$1.00.00 \$1.00.00 \$1.00.00 \$1.00.00 \$1.00.00 \$1.00.00 \$1.00.00 \$1.00.00 \$1.00.00 \$1.00.00 \$1.00.00 \$1.00.00 \$1.00.00 \$1.00.00 \$1.00.00 \$1.00.00 | | | | | | | |
| 260-549-020-000 9915-5 SBMADON AVE | | | | | | | _ |
| 2-06-06-06-00000 9818 S SURMEYA NE | | | | | | | |
| 2-66-20-20-20-20-20-20-20-20-20-20-20-20-20- | | | | | | , | 7/31/1992 - |
| 266-51-12-01-0000 921.5 SBANKDON AVE | | | | | | | |
| 26.5-11.2-10.0-0000 | 26-07-161-015-0000 | | | | | | |
| 23-31-08-00-000 2812 SERVEN DEF Covered by City SE2 10 SOUTH GISCAGO Unversified Covered by City SE2 Covered by | 26-06-412-014-0000 | 9216 S BRANDON AVE | | RS-3 | 10 SOUTH CHICAGO | Verified | |
| 21-31-12-20-00-0000 | 26-05-112-010-0000 | 9121 S BURLEY AVE | Owned by City - | RS-2 | 10 SOUTH CHICAGO | Unverified | - |
| 26-59-200-11-0000 | 21-31-408-041-0000 | 8419 S BAKER AVE | Owned by City - | | 10 SOUTH CHICAGO | | - |
| 26-51-16-0807-0000 3015 BURLEY NE | 21-31-422-040-0000 | 2822 E 87TH ST | | | | | |
| 2-50-1310-101-0000 8122-5 SEAZMARA AVE Owned by City - RT-4 10 SOUTH CHICAGO Unwerfield - PARCELLO COMMON STATE SEATER AND AVE Owned by City - RT-4 10 SOUTH CHICAGO Unwerfield - PARCELLO COMMON STATE SEATER AND AVE Owned by City - RT-4 10 SOUTH CHICAGO Unwerfield - PARCELLO COMMON STATE SEATER AND AVE Owned by City - RT-4 10 SOUTH CHICAGO Unwerfield - PARCELLO COMMON STATE SEATER AND AVE OWNED BY CITY - RT-13-5 10 SOUTH CHICAGO Unwerfield - PARCELLO COMMON STATE SEATER AND AVE OWNED BY CITY - RT-13-5 10 SOUTH CHICAGO Unwerfield - PARCELLO COMMON STATE SEATER AND AVE OWNED BY CITY - RT-13-5 10 SOUTH CHICAGO Unwerfield - PARCELLO COMMON STATE SEATER AND AVE OWNED BY CITY - RT-14 10 SOUTH CHICAGO Unwerfield - PARCELLO COMMON STATE SEATER AND AVE OWNED BY CITY - RT-14 10 SOUTH CHICAGO Unwerfield - PARCELLO COMMON STATE SEATER AND AVE OWNED BY CITY - RT-14 10 SOUTH CHICAGO Unwerfield - PARCELLO COMMON STATE SEATER AND AVE OWNED BY CITY - RT-14 10 SOUTH CHICAGO Unwerfield - PARCELLO COMMON STATE SEATER AND AVE OWNED BY CITY - RT-14 10 SOUTH CHICAGO Unwerfield - PARCELLO COMMON STATE SEATER AND AVE OWNED BY CITY - RT-14 10 SOUTH CHICAGO Unwerfield - PARCELLO COMMON STATE SEATER AND AVE OWNED BY CITY - RT-14 10 SOUTH CHICAGO Unwerfield - PARCELLO COMMON STATE SEATER AND AVE OWNED BY CITY - RT-14 10 SOUTH CHICAGO Unwerfield - PARCELLO COMMON STATE SEATER AND AVE OWNED BY CITY - RT-14 10 SOUTH CHICAGO Unwerfield - PARCELLO COMMON STATE SEATER AND AVE OWNED BY CITY - RT-14 10 SOUTH CHICAGO Unwerfield - PARCELLO COMMON STATE SEATER AND AVE OWNED BY CITY - RT-14 10 SOUTH CHICAGO Unwerfield - PARCELLO COMMON STATE SEATER AND AVE OWNED BY CITY - RT-14 10 SOUTH CHICAGO Unwerfield - PARCELLO COMMON STATE SEATER AND AVE OWNED BY CITY - RT-14 10 SOUTH CHICAGO Unwerfield - PARCELLO COMMON STATE SEATER AND AVE OWNED BY CITY - RT-14 10 SOUTH CHICAGO Unwerfield - PARCELLO COMMON STATE SEATER AND AVE OWNED BY CITY - RT-14 10 SOUTH CHICAGO Unwerfield - PARCELLO COMMON STATE SEATER AND AVE OWNED BY CITY - RT-14 10 SOUTH CHICAGO UNWERFIE | | | | | | | - |
| 26-05-12-03-20-0000 872-5 SECAMARA AVE 0-06-01-01-0000 872-5 SECAMARA AVE 0-06-01-01-0000 873-5 SECAMARA AVE 0-06-01-01-01-0000 873-05-01-01-0000 874-05-01-01-0000 874-05-01-01-01-0000 874-05-01-01-01-0000 874-01-01-01-01-0000 874-01-01-01-01-0000 874-01-01-01-01-0000 874-01-01-01-01-0000 874-01-01-01-01-0000 874-01-01-01-01-0000 874-01-01-01-01-01-01-01-01-01-01-01-01-01- | | | | | | | - |
| 2-6-0-12-01-00-0000 | | | | | | | 7/10/2002 - |
| 2-69-130-240-00000 S82 S BUFFARD AVE | | | | | | | - |
| 2-6-0-18 (0.33-0.000 9.938 S BUFFA (0.AVE 0.0med by City 8-3 10. SOUTH CHICAGO Unverfilled - - - 2-6-0-15 (0.415 (0.415 (0.415 (0.415 (0.415 (0.415 (0.415 (0.415 (0.415 (0.415 (0.415 (0.415 (0.415 (0.415 (0.415 (0.415 (0.415 (0.415 (0.415 (0.415 (0.415 (0.415 (0.415 (0.415 (0.415 (0.415 (0.415 (0.415 (0.415 (0.415 (0.415 (0.415 (0.415 (0.415 (0.415 (0.415 (0.415 (0.415 (0.415 (0.415 (0.415 (0.415 (0.415 (0.415 (0.415 (0.415 (0.415 (0.415 (0.415 (0.415 (0.415 (0.415 (0.415 (0.415 (0.415 (0.415 (0.415 (0.415 (0.415 (0.415 (0.415 (0.415 (0.415 (0.415 (0.415 (0.415 (0.415 (0.415 (0.415 (0.415 (0.415 (0.415 (0.415 (0.415 (0.415 (0.415 (0.415 (0.415 (0.415 (0.415 (0.415 (0.415 (0.415 (0.415 (0.415 (0.415 (0.415 (0.415 (0.415 (0.415 (0.415 (0.415 (0.415 (0.415 (0.415 (0.415 (0.415 (0.415 (0.415 (0.415 (0.415 (0.415 (0.415 (0.415 (0.415 (0.415 (0.415 (0.415 (0.415 (0.415 (0.415 (0.415 (0.415 (0.415 (0.415 (0.415 (0.415 (0.415 (0.415 (0.415 (0.415 (0.415 (0.415 (0.415 (0.415 (0.415 (0.415 (0.415 (0.415 (0.415 (0.415 (0.415 (0.415 (0.415 (0.415 (0.415 (0.415 (0.415 (0.415 (0.415 (0.415 (0.415 (0.415 (0.415 (0.415 (0.415 (0.415 (0.415 (0.415 (0.415 (0.415 (0.415 (0.415 (0.415 (0.415 (0.415 (0.415 (0.415 (0.415 (0.415 (0.415 (0.415 (0.415 (0.415 (0.415 (0.415 (0.415 (0.415 (0.415 (0.415 (0.415 (0.415 (0.415 (0.415 (0.415 (0.415 (0.415 (0.415 (0.415 (0.415 (0.415 (0.415 (0.415 (0.415 (0.415 (0.415 (0.415 (0.415 (0.415 (0.415 (0.415 (0.415 (0.415 (0.415 (0.415 (0.415 (0.415 (0.415 (0.415 (0.415 (0.415 (0.415 (0.415 (0.415 (0.415 (0.415 (0.415 (0.415 (0.415 (0.415 (0.415 (0.415 (0.415 (0.415 (0.415 (0.415 (0.415 (0.415 (0.415 (0.415 (0.415 (0.415 (0.415 (0.415 (0.415 (0.415 (0.415 (0.415 (0.415 (0.415 (0.415 (0.415 (0.415 (0.415 (0.415 (0.415 (0.415 (0.415 (0.415 (0.415 (0.415 (0.415 (0.415 (0.415 (0.415 (0.415 (0.415 (0.415 (0.415 (0.415 (0.415 (0.415 (0.415 (0.415 (0.415 (0.415 (0.415 (0.415 (0.415 (0.415 (0.415 (0.415 (0.415 (0.415 (0.415 (0.415 (0.415 (0.415 (0.415 (0.415 (0.415 (0.415 (0.415 (0.415 | | | | | | | - |
| 5-06-195-101-000000 | | | | | | | |
| 2-60-513-00-10000 SB1 S BALTMORE AVE | | | | | | | |
| 2-60-62210-01-0000 | | | | | | | = = |
| 5-66-22/0-15-0000 | | | | | | | |
| 26-03-13-00-0000 8943 SBRANDON AVE Owned by City - RT-4 10 SOUTH CHICAGO Unverified - Co-51-13-03-00-0000 9128 S MACKINAW AVE Owned by City - RT-4 10 SOUTH CHICAGO Unverified - C-50-51-13-03-00-000 305 € 29/10 ST Owned by City - RT-5 10 SOUTH CHICAGO Unverified - C-50-51-13-03-00-000 805 € 29/10 ST Owned by City - RT-5 10 SOUTH CHICAGO Unverified - C-50-51-13-03-00-000 805 € 29/10 ST Owned by City - RT-5 10 SOUTH CHICAGO Unverified - C-50-51-13-03-00-000 805 SBALTIMORE AVE Owned by City - RT-5 10 SOUTH CHICAGO Unverified - C-50-51-13-03-00-000 805 SBALTIMORE AVE Owned by City - RT-5 10 SOUTH CHICAGO Unverified - C-50-51-13-00-00-00 815 S BURLEY AVE Owned by City - RT-5 10 SOUTH CHICAGO Unverified - C-50-51-13-00-00-00 815 S BURLEY AVE Owned by City - RT-5 10 SOUTH CHICAGO Unverlied - C-50-51-13-00-00-00 815 S BURLEY AVE Owned by City - RT-5 10 SOUTH CHICAGO Unverlied - C-50-51-13-00-00-00 815 S BURLEY AVE Owned by City - RT-5 10 SOUTH CHICAGO Unverlied - C-50-51-13-00-00-00 815 S BURLEY AVE Owned by City - RT-5 10 SOUTH CHICAGO Unverlied - C-50-64-12-00-00-00 815 S BURLEY AVE Owned by City - RT-5 10 SOUTH CHICAGO Unverlied - C-50-64-12-00-00-00 815 S BURLEY AVE Owned by City - RT-5 10 SOUTH CHICAGO Unverlied - C-50-64-12-00-00-00 815 S BURLEY AVE Owned by City - RT-4 10 SOUTH CHICAGO Unverlied - 10/3/8/2000 - 21-32-32-00-00-00 815 S BURLEY AVE Owned by City - RT-4 10 SOUTH CHICAGO Unverlied - 10/3/8/2000 - 21-32-32-00-00-00 815 S BURLEY AVE Owned by City - RT-4 10 SOUTH CHICAGO Unverlied - 10/3/8/2000 - 21-32-34-00-00-00 815 S BURLEY AVE Owned by City - RT-4 10 SOUTH CHICAGO Unverlied - 10/3/8/2000 - 21-32-34-00-00-00 90-55 S BURLEY AVE Owned by City - RT-4 10 SOUTH CHICAGO Unverlied - 10/3/8/2000 - 21-32-34-00-00-00 90-55 S BURLEY AVE Owned by City - RT-4 10 SOUTH CHICAGO Unverlied - 10/3/8/2000 - 21-32-34-00-00-00 90-55 S BURLEY AVE Owned by City - RT-4 10 SOUTH CHICAGO Unverlied - 10/3/8/2000 - 21-32-34-00-00-00 90-55 S BURLEY AVE Owned by City - RT-3 10 SOUTH CHICAGO Unverlied - 10/3/8/2000 - 21-32-34-00-0 | | | | | | | - |
| 26-05-113-026-0000 | | | | | | | |
| 26-05-131-30-34-0000 336 E 92ND ST | 26-05-113-006-0000 | 3319 E 91ST ST | | RS-2 | 10 SOUTH CHICAGO | Unverified | = = |
| 26-05-113-039-0000 3316 F SYND ST | 26-05-113-026-0000 | 9128 S MACKINAW AVE | Owned by City - | RT-4 | 10 SOUTH CHICAGO | Unverified | - |
| 2-66-218-024-0000 8908 5 BALTMORE AVE | | | | | | | |
| 26-18-21-009-0000 108.21 S BURLEY AVE | | | | | | | - |
| 21-32-201-016-0000 | | | | | | | - |
| 1-23-208-070-000 | | | | | | | |
| 21-32-208-007-0000 SS17 SBANDON AVE Owned by City S-2 10 SOUTH CHICAGO Unverified - - | | | | | | | - |
| 26-66-113-004-0000 321.1 E 92ND ST | | | | | | | |
| 26-06-112-004-0000 3106 E 92ND ST | | | | | | | _ |
| 2605-113-042-0000 3316 E 92ND ST | | | , , | | | | |
| 26-08-110-009-0000 99.25 EWING AVE Owned by City - 83-1 10 EAST SIDE Verified 10/6/2015 - 26-05-102-07-0000 8810 S BUFFALO AVE Owned by City - 87-3 10 SOUTH CHICAGO Unverified - - - | | | | | | | 10/24/2000 - |
| 26-51-102-027-0000 | 21-32-208-030-0000 | 8556 S BURLEY AVE | Owned by City - | RT-4 | 10 SOUTH CHICAGO | Verified | 10/30/2000 - |
| 21-31-407-001-0000 | 26-08-110-009-0000 | 9925 S EWING AVE | | | | | |
| 21-31-408-036-0000 8421 S BAKER AVE Owned by City - RT-4A 10 SOUTH CHICAGO Unverified - 21-31-408-042-0000 8421 S BAKER AVE Owned by City - RT-4A 10 SOUTH CHICAGO Unverified - 21-31-408-045-0000 8425 S BAKER AVE Owned by City - RT-4A 10 SOUTH CHICAGO Unverified - 21-31-408-045-0000 840 S BAKER AVE Owned by City - RT-4A 10 SOUTH CHICAGO Unverified - 21-31-408-045-0000 880 S BB18 S BUFFALO AVE Owned by City - RT-35. 10 SOUTH CHICAGO Unverified - 26-05-102-031-0000 880 S BB18 S BUFFALO AVE Owned by City - RT-3.5 10 SOUTH CHICAGO Unverified - 26-05-102-031-0000 8717 S COMMERCIAL AVE Owned by City - RT-3.5 10 SOUTH CHICAGO Unverified - 26-05-102-031-0000 8717 S COMMERCIAL AVE Owned by City - RT-3.5 10 SOUTH CHICAGO Unverified - 26-05-109-011-0000 9003 S BUFFALO AVE Owned by City - R5-2 10 SOUTH CHICAGO Unverified - 26-05-109-011-0000 9003 S BUFFALO AVE Owned by City - R5-2 10 SOUTH CHICAGO Unverified - 26-05-109-011-0000 9006 S MACKINAW AVE Owned by City - R5-2 10 SOUTH CHICAGO Unverified - 26-05-109-031-0000 3308 E 91ST ST Owned by City - R5-2 10 SOUTH CHICAGO Unverified - 26-05-109-035-0000 3316 E 91ST ST Owned by City - R5-2 10 SOUTH CHICAGO Unverified - 26-05-102-045-0000 8854 S BUFFALO AVE Owned by City - R7-3.5 10 SOUTH CHICAGO Unverified - 26-05-103-0000 8849 S BUFFALO AVE Owned by City - R7-3.5 10 SOUTH CHICAGO Unverified - 26-05-105-014-0000 8933 S BUFFALO AVE Owned by City - R7-3.5 10 SOUTH CHICAGO Unverified - 26-05-105-001-0000 8933 S BUFFALO AVE Owned by City - R7-3.5 10 SOUTH CHICAGO Unverified - 26-05-105-001-0000 8933 S BUFFALO AVE Owned by City - R7-3.5 10 SOUTH CHICAGO Unverified - 26-05-105-001-0000 8933 S BUFFALO AVE Owned by City - R7-3.5 10 SOUTH CHICAGO Unverified - 26-05-105-001-0000 8933 S BUFFALO AVE Owned by City - R7-3.5 10 SOUTH CHICAGO Unverified - 26-05-105-001-0000 8933 S BUFFALO AVE Owned by City - R7-3.5 10 SOUTH CHICAGO Unverified - 21-32-206-001-0000 8935 S BUREY AVE Owned by City - R7-4 10 SOUTH CHICAGO Unverified - 21-32-206-001-0000 8934 S BUREY AVE Owned by City - R7-4 10 SOUT | | | | | | | - |
| 21-31-408-042-0000 | | | | | | | - |
| 21-31-408-045-0000 8425 S BAKER AVE Owned by City - RT-4A 10 SOUTH CHICAGO Unverified | | | | | | | = = |
| 21-31-415-002-0000 8404 \$ BAKER AVE Owned by City - RT-4. 10 SOUTH CHICAGO Unverified | | | | | | | - |
| 26-05-102-030-0000 8818 S BUFFALO AVE Owned by City - RT-3.5 10 SOUTH CHICAGO Unverified | | | | | | | - |
| 26-05-102-031-0000 8820 S BUFFALO AVE Owned by City - RT-3.5 10 SOUTH CHICAGO Unverified | | | | | | | - |
| 26-06-203-007-0000 8717 \$ COMMERCIAL AVE Owned by City - 81-2 10 SOUTH CHICAGO Unverified - 26-05-109-012-0000 9033 \$ BUFFALO AVE Owned by City - 85-2 10 SOUTH CHICAGO Unverified - 26-05-109-019-0000 9006 \$ MACKINAW AVE Owned by City - 85-2 10 SOUTH CHICAGO Unverified - 26-05-109-031-0000 3308 £ 91ST ST Owned by City - 85-2 10 SOUTH CHICAGO Unverified - 26-05-109-035-0000 3316 £ 91ST ST Owned by City - 85-2 10 SOUTH CHICAGO Unverified - 26-05-109-035-0000 8854 \$ BUFFALO AVE Owned by City - 85-2 10 SOUTH CHICAGO Unverified - 26-05-103-026-0000 8849 \$ BUFFALO AVE Owned by City - 87-3.5 10 SOUTH CHICAGO Unverified - 26-05-103-0120-0000 8933 \$ BUFFALO AVE Owned by City - 87-3.5 10 SOUTH CHICAGO Unverified - 26-05-105-014-0000 8935 \$ BUFFALO AVE Owned by City - 87-3.5 10 SOUTH CHICAGO Unverified - 26-05-105-015-0000 8935 \$ BUFFALO AVE Owned by City - 87-3.5 10 SOUTH CHICAGO Unverified - 26-05-105-015-0000 8935 \$ BUFFALO AVE Owned by City - 87-3.5 10 SOUTH CHICAGO Unverified - 26-05-105-015-0000 8935 \$ BUFFALO AVE Owned by City - 87-3.5 10 SOUTH CHICAGO Unverified - 26-05-100-004-0000 8932 \$ BALTIMORE AVE Owned by City - 87-4 10 SOUTH CHICAGO Unverified - 26-05-100-004-0000 8717 \$ BURLEY AVE Owned by City - 87-4 10 SOUTH CHICAGO Unverified - 26-05-100-004-0000 8717 \$ BURLEY AVE Owned by City - 87-4 10 SOUTH CHICAGO Unverified - 21-32-205-003-0000 8438 \$ BURLEY AVE Owned by City - 87-4 10 SOUTH CHICAGO Unverified - 21-32-205-003-0000 8540 \$ BURLEY AVE Owned by City - 87-4 10 SOUTH CHICAGO Unverified - 21-32-205-003-0000 8540 \$ BURLEY AVE Owned by City - 87-4 10 SOUTH CHICAGO Unverified - 21-32-205-003-0000 8540 \$ BURLEY AVE Owned by City - 87-4 10 SOUTH CHICAGO Unverified - 25-05-05-037-0000 8505 \$ BALTIMORE AVE Owned by City - 87-3 10 SOUTH CHICAGO Unverified - 25-05-05-037-0000 8505 \$ BALTIMORE AVE Owned by City - 88-3 10 SOUTH CHICAGO Unverified - 25-05-05-037-0000 805 \$ BALTIMORE AVE Owned by City - 88-3 10 SOUTH CHICAGO Unverified - 25-05-05-05-0000 10711 \$ HOXIX AVE Owned by City - 88-3 10 SOUTH CHICAGO Unverifi | | | | | | | - |
| 26-05-109-012-0000 9033 S BUFFALO AVE Owned by City - RS-2 10 SOUTH CHICAGO Unverified | | | | | | | - |
| 26-05-109-019-0000 9006 S MACKINAW AVE Owned by City - RS-2 10 SOUTH CHICAGO Unverified | | | | | | | - |
| 26-05-109-031-0000 3308 E 91ST ST Owned by City - RS-2 10 SOUTH CHICAGO Unverified | | | | | | | - |
| 26-05-109-035-0000 3316 E 91ST ST Owned by City - RS-2 10 SOUTH CHICAGO Unverified | | | | | | | - |
| 26-05-102-045-0000 8854 S BUFFALO AVE Owned by City - RT-3.5 10 SOUTH CHICAGO Unverified | | | | | | | - |
| 26-05-105-014-0000 8933 S BUFFALO AVE Owned by City - RT-3.5 10 SOUTH CHICAGO Unverified | | | | RT-3.5 | | Unverified | = = |
| 26-05-105-0000 8935 S BUFFALO AVE Owned by City - RT-3.5 10 SOUTH CHICAGO Unverified | | | | | | | - |
| 26-06-219-005-0000 8923 S BALTIMORE AVE Owned by City - RT-4 10 SOUTH CHICAGO Unverified - - - - - - - - - - - - - - - - - - - - - - - - - - - - - - - - - - - - - - - - - - - - - - - - - - - - - - - - - - - - - - - - - - - - - - - - - - - - - - - - - - - - - - - - - - - - - - - - | | | | | | | - |
| 26-05-100-004-0000 8717 S BURLEY AVE Owned by City - RT-4 10 SOUTH CHICAGO Unverified | | | | | | | = = |
| 26-18-206-012-0000 10729 S BUFFALO AVE Owned by City - RS-2 10 EAST SIDE Unverified | | | | | | | - |
| 21-32-204-039-0000 8438 S BURLEY AVE Owned by City - RT-4 10 SOUTH CHICAGO Unverified - - - - - - - - - - - - - - - - - - - - - - - - - - - - - - - - - - - - - - - - - - - - - - - - - - - - - - - - - - - - - - - - - - - - - - - - - - - - - - - - - - - - - - - - - - - - - - - - | | | | | | | - |
| 21-32-205-003-0000 8405 \$ BURLEY AVE Owned by City - RT-4 10 SOUTH CHICAGO Unverified | | | | | | | - |
| 21-32-208-024-0000 8540 S BURLEY AVE Owned by City - RT-4 10 SOUTH CHICAGO Unverified | | | | | | | - |
| 26-06-612-025-0000 9242 S BRANDON AVE Owned by City - RS-3 10 SOUTH CHICAGO Unverified - - - - - - - - - - - - - - - - - - - - - - - - - - - - - - - - - - - - - - - - - - - - - - - - - - - - - - - - - - - - - - - - - - - - - - - - - - - - - - - - - - - - - - - - - - - - - - - - | | | | | | | - |
| 21-31-428-002-0000 8605 S BALTIMORE AVE Owned by City - RS-3 10 SOUTH CHICAGO Unverified - - 25-13-206-005-0000 10711 S HOXIE AVE Owned by City - RS-3 10 SOUTH DEERING Unverified - - 26-06-211-003-0000 8807 S HOUSTON AVE Owned by City - B3-2 10 SOUTH CHICAGO Partially Verified - - 26-05-105-037-0000 8934 S MACKINAW AVE Owned by City - RS-2 10 SOUTH CHICAGO Unverified - - 26-06-413-036-0000 3220 E 93RD ST Owned by City - B2-2 10 SOUTH CHICAGO Partially Verified - | | | | | | | - |
| 25-13-206-005-0000 10711 S HOXIE AVE Owned by City - RS-3 10 SOUTH DEERING Unverified - - - - - - - - - - - - - - - - - - - - - - - - - - - - - - - - - - - - - - - - - - - - - - - - - - - - - - - - - - - - - - - - - - - - - - - - - - - - - - - - - - - - - - - - - - - - - - - - | | | | | | | _ |
| 26-06-211-003-0000 8807 S HOUSTON AVE Owned by City - B3-2 10 SOUTH CHICAGO Partially Verified - - - - - - - - - - - - - - - - - - - - - - - - - - - - - - - - - - - - - - - - - - - - - - - - - - - - - - - - - - - - - - - - - - - - - - - - - - - - - - - - - - - - - - - - - - - - - - - - <td></td> <td></td> <td></td> <td></td> <td></td> <td></td> <td>-</td> | | | | | | | - |
| 26-05-105-037-0000 8934 \$ MACKINAW AVE Owned by City - RS-2 10 SOUTH CHICAGO Unverified 26-06-413-036-0000 3220 E 93RD ST Owned by City - B2-2 10 SOUTH CHICAGO Partially Verified | | | | | | | - |
| 26-06-413-036-0000 3220 E 93RD ST Owned by City - B2-2 10 SOUTH CHICAGO Partially Verified | | | | | | | - |
| 26-05-106-008-0000 8923 S MACKINAW AVE Owned by City - RS-2 10 SOUTH CHICAGO Partially Verified | | | Owned by City - | | | | - |
| | 26-05-106-008-0000 | 8923 S MACKINAW AVE | Owned by City - | RS-2 | 10 SOUTH CHICAGO | Partially Verified | - |
| | | | | | | | |

| 26-05-113-031-0000 | 9142 S MACKINAW AVE | Owned by City - | RM-5 | 10 SOUTH CHICAGO | Unverified | - | _ |
|--------------------------------------------------------------------------------------------------------------------------------------------------------------------------------------------------------------------------------------------------------------------------------------------------------------------------------------------------------------------------------------------------------------------------------------------------------------------------------------------------------------------------------------------------------------------------------------------------------------------------------------------------------------------------------------------------------------------------------------------------------------------------------------------------------------------------------------------------------------------------------------------------------------------------------------------------------------------------------------------------------------------------------------------------------------------------------------------------------------------------------------------------------------------------------------------------------------------------------------------------------------------------------------------------------------------------------------------------------------------------------------------------------------------------------------------------------------------------------------------------------------------------------------------------------------------------------------------------------------------------------------------------------------------------------------------------------------------------------|--------------------------------------------------------------------------------------------------------------------------------------------------------------------------------------------------------------------------------------------------------------------------------------------------------------------------------------------------------------------------------------------------------------------------------------------------------------------------------------------------------------------------------------------------------------------------------------------------------------------------------------------------------------------------------------------------------------------------------------------------------------------------------------------------------------------------------------------------------------------------------------------------------------------------------------------------------------------------------------------------------------------------------------------------------------------------------------------------------------------------------------------------------------------------------------------------------------------------------------------------------------------------------------------------------------------------------------------------------------------------------------------------------------------------------------------------------------------------------------------------------------------------------------------------------------------------------------------------------------------------------------------------------------------------------------------------------------------------------------------------------------------------------------------------------------------------------------------------------------------------------------------------------------------------------------------------------------------------------------------------------------------------------------------------------------------------------------------------------------------------------|--------------------------------------------------------------------------------------------------------------------------------------------------------------------------------------------------------------------------------------------------------------------------------------------------------------------------------------------------------------------------------------------------------------------------------------------------------------------------------------------------------------------------------------------------------------------------------------------------------------------------------------------------------------------------------------------------------------------------------------------------------------------------------------------------------------------------------------------------------------------------------------------------------------------------------------------------------------------------------------------------------------------------------------------------------------------------------------------------------------------------------------------------------------------------------------------------------------------------------------------------------------------------------------------------------------------------------------------------------------------------------------------------------------------------------------------------------------------------------------------------------------------------------------------------------------------------------------------------------------------------------------------------------------------------------------------------------------------------------------------------------------------------------------------------------------------------------------------------------------------------------------------------------------------------------------------------------------------------------------------------------------------------------------------------------------------------------------------------------------------------------|------------------------------------------------------------------------------------------------------------------------------------------------------------------------------------------------------------------------------------------------------------------------------------------------------------------------------------------------------------------------------------------------------------------------------------------------------------------------------------------------------------------------------------------------------------------------------------------------------------------------------------------------------------------------------------------------------------------------------------------------------|--------------------------------------------------------------------------------------------------------------------------------------------------------------------------------------------------------------------------------------------------------------------------------------------------------------------------------------------------------------------------------------------------------------------------------------------------------------------------------------------------------------------------------------------------------------------------------------------------------------------------------------------------------------------------------------------------------------------------------------------------------------------------------------------------------------------------------------------------------------------------------------------------------------------------------------------------------------------------------------------------------------------------------------------------------------------------------------------------------------------------------------------------------------------------------------------------------------------------------------------------------------------------------------------------------------------------------------------------------------------------------------------------------------------------------------------------------------------------------------------------------------------------------------------------------------------------------------------------------------------------------------------------------------------------------------------------------------------------------------------------------------------------------------------------------------------------------------------------------------------------------------------------------------------------------------------------------------------------------------------------------------------------------------------------------------------------------------------------------------------------------|----------------------------------------------------------------------------------------------------------------------------------------------------------------------------------------------------------------------------------------------------------------------------------------------------------------------------------------------------------------------------------------------------------------------------------------------------------------------------------------------------------------------------------------------------------------------------------------------------------------------------------------------------------------------------------------------------------------------------------------------------------------------------------------------------------------------------------------------------------------------------------------------------------------------------------------------------------------------------------------------------------------------------------------------------------|--------|---|
| 26-30-306-026-0000 | 2954 E 127TH ST | Owned by City - | RS-2 | 10 SOUTH DEERING | Partially Verified | - | - |
| 26-05-102-008-0000 | 8819 S BURLEY AVE | Owned by City - | RT-4 | 10 SOUTH CHICAGO | Unverified | - | - |
| 26-05-107-041-0000 | 8948 S LAKE SHORE DR | Owned by City - | RS-2 | 10 SOUTH CHICAGO | Partially Verified | - | - |
| 26-06-220-046-0000 | 3200 E 90TH ST | Owned by City - | RT-4 | 10 SOUTH CHICAGO | Unverified | - | - |
| 26-05-101-039-0000 | 3312 E 88TH ST | Owned by City - | RS-2 | 10 SOUTH CHICAGO | Partially Verified | - | - |
| 21-32-202-023-0000 | 8355 S BUFFALO AVE | Owned by City - | RT-4 | 10 SOUTH CHICAGO | Partially Verified | - | - |
| 26-19-206-001-0000 | 11701 S BURLEY AVE | Owned by City - | PMD 6 | 10 HEGEWISCH 10 SOUTH CHICAGO | Unverified | - | - |
| 21-32-205-038-0000 | 8440 S BUFFALO AVE 9246 S BALTIMORE AVE | Owned by City - | RT-4 | 10 SOUTH CHICAGO | Unverified Unverified | - | - |
| 26-06-411-044-0000 26-05-105-038-0000 | 8936 S MACKINAW AVE | Owned by City - Owned by City - | M1-2 RS-2 | 10 SOUTH CHICAGO | Unverified | - | - |
| 21-31-423-040-0000 | 2848 E 87TH ST | Owned by City - | B3-2 | 10 SOUTH CHICAGO | Unverified | | - |
| 26-07-164-004-0000 | 10110 S COMMERCIAL AVE | Owned by City - | RS-2 | 10 SOUTH DEERING | Unverified | _ | _ |
| 26-05-103-027-0000 | 8808 S MACKINAW AVE | Owned by City - | RS-2 | 10 SOUTH CHICAGO | Unverified | _ | _ |
| 21-31-415-003-0000 | 8406 S BAKER AVE | Owned by City - | RT-4A | 10 SOUTH CHICAGO | Partially Verified | - | _ |
| 26-18-211-005-0000 | 10811 S BURLEY AVE | Owned by City - | M1-2 | 10 EAST SIDE | Unverified | - | _ |
| 26-05-100-005-0000 | 8721 S BURLEY AVE | Owned by City - | RT-4 | 10 SOUTH CHICAGO | Unverified | - | - |
| 26-08-109-001-0000 | 9901 S AVENUE L | Owned by City - | RS-3 | 10 EAST SIDE | Unverified | - | - |
| 26-07-164-003-0000 | 10108 S COMMERCIAL AVE | Owned by City - | RS-2 | 10 SOUTH DEERING | Unverified | - | - |
| 26-05-101-040-0000 | 3314 E 88TH ST | Owned by City - | RS-2 | 10 SOUTH CHICAGO | Partially Verified | - | - |
| 26-06-223-012-0000 | 9031 S EXCHANGE AVE | Owned by City - | RT-4 | 10 SOUTH CHICAGO | Unverified | - | - |
| 26-06-412-029-0000 | 3132 E 93RD ST | Owned by City - | M1-2 | 10 SOUTH CHICAGO | Partially Verified | - | - |
| 21-32-205-009-0000 | 8423 S BURLEY AVE 9516 S AVENUE N | Owned by City - | RT-4 PMD 6 | 10 SOUTH CHICAGO | Partially Verified Unverified | - | - |
| 26-05-306-009-0000 21-32-205-032-0000 | 8424 S BUFFALO AVE | Owned by City - Owned by City - | RT-4 | 10 EAST SIDE 10 SOUTH CHICAGO | Unverified | - | - |
| 26-05-102-007-0000 | 8817 S BURLEY AVE | Owned by City - | RT-4 | 10 SOUTH CHICAGO | Unverified | _ | - |
| 26-31-211-023-0000 | 13153 S BURLEY AVE | Owned by City - | RS-3 | 10 HEGEWISCH | Unverified | - | _ |
| 26-18-211-019-0000 | 10847 S BURLEY AVE | Owned by City - | M1-2 | 10 EAST SIDE | Unverified | _ | _ |
| 26-06-411-017-0000 | 9218 S BALTIMORE AVE | Owned by City - | M1-2 | 10 SOUTH CHICAGO | Partially Verified | - | _ |
| 21-32-205-001-0000 | 8401 S BURLEY AVE | Owned by City - | RT-4 | 10 SOUTH CHICAGO | Unverified | - | _ |
| 21-31-427-026-0000 | 8624 S BALTIMORE AVE | Owned by City - | RS-3 | 10 SOUTH CHICAGO | Unverified | - | - |
| 26-06-411-033-0000 | 3056 E 93RD ST | Owned by City - | M1-2 | 10 SOUTH CHICAGO | Partially Verified | = | - |
| 26-06-210-012-0000 | 8833 S COMMERCIAL AVE | Owned by City - | B1-2 | 10 SOUTH CHICAGO | Unverified | - | - |
| 26-06-412-028-0000 | 3128 E 93RD ST | Owned by City - | M1-2 | 10 SOUTH CHICAGO | Partially Verified | - | - |
| 26-06-218-020-0000 | 8953 S HOUSTON AVE | Owned by City - | RT-4 | 10 SOUTH CHICAGO | Partially Verified | - | - |
| 26-06-210-027-0000 | 8812 S HOUSTON AVE | Owned by City - | RS-3 | 10 SOUTH CHICAGO | Unverified | - | - |
| 26-18-211-022-0000 | 10855 S BURLEY AVE | Owned by City - | M1-2 | 10 EAST SIDE | Unverified | - | - |
| 26-18-211-024-0000 | 10859 S BURLEY AVE | Owned by City - | M1-2 | 10 EAST SIDE | Unverified | - | - |
| 26-18-211-013-0000 | 10831 S BURLEY AVE | Owned by City - | M1-2 | 10 EAST SIDE | Unverified | - | - |
| 26-05-101-033-0000 26-06-412-027-0000 | 8740 S MACKINAW AVE 3126 E 93RD ST | Owned by City - | RS-2 M1-2 | 10 SOUTH CHICAGO 10 SOUTH CHICAGO | Partially Verified | - | - |
| 26-05-116-034-0000 | 9316 S HARBOR AVE | Owned by City - Owned by City - | RS-2 | 10 SOUTH CHICAGO | Partially Verified Partially Verified | _ | - |
| 26-30-305-039-0000 | 12602 S EXCHANGE AVE | Owned by City - | PMD 6 | 10 SOUTH DEERING | Unverified | _ | |
| 21-31-412-001-0000 | 8418 S BALTIMORE AVE | Owned by City - | RS-3 | 10 SOUTH CHICAGO | Unverified | _ | _ |
| 26-31-410-023-0000 | 13542 S BRANDON AVE | Owned by City - | PMD 6 | 10 HEGEWISCH | Partially Verified | - | _ |
| 26-05-106-007-0000 | 8921 S MACKINAW AVE | Owned by City - | RS-2 | 10 SOUTH CHICAGO | Partially Verified | - | _ |
| 26-31-116-017-0000 | 13336 S COMMERCIAL AVE | Owned by City - | C1-1 | 10 HEGEWISCH | Unverified | - | - |
| 21-32-200-045-0000 | 8356 S BURLEY AVE | Owned by City - | RT-4 | 10 SOUTH CHICAGO | Unverified | - | - |
| 26-31-100-007-0000 | 13000 S TORRENCE AVE | Owned by City - | M2-2 | 10 HEGEWISCH | Unverified | - | - |
| 26-06-412-026-0000 | 3124 E 93RD ST | Owned by City - | M1-2 | 10 SOUTH CHICAGO | Partially Verified | - | - |
| 21-31-411-006-0000 | 8413 S ESCANABA AVE | | | | | | _ |
| | | Owned by City - | RS-3 | 10 SOUTH CHICAGO | Unverified | - | |
| 26-05-105-034-0000 | 8926 S MACKINAW AVE | Owned by City - | RS-2 | 10 SOUTH CHICAGO | Unverified | - - | - |
| 26-05-105-034-0000 26-06-422-002-0000 | 8926 S MACKINAW AVE 2917 E 94TH ST | Owned by City - Owned by City - | RS-2 M1-2 | 10 SOUTH CHICAGO 10 CALUMET HEIGHTS | Unverified Unverified | - | - |
| 26-05-105-034-0000 26-06-422-002-0000 26-18-205-032-0000 | 8926 S MACKINAW AVE 2917 E 94TH ST 10716 S BUFFALO AVE | Owned by City - Owned by City - Owned by City - | RS-2 M1-2 RS-2 | 10 SOUTH CHICAGO 10 CALUMET HEIGHTS 10 EAST SIDE | Unverified Unverified Partially Verified | - | - |
| 26-05-105-034-0000 26-06-422-002-0000 26-18-205-032-0000 26-05-106-010-0000 | 8926 S MACKINAW AVE 2917 E 94TH ST 10716 S BUFFALO AVE 8927 S MACKINAW AVE | Owned by City - Owned by City - Owned by City - Owned by City - | RS-2 M1-2 RS-2 RS-2 | 10 SOUTH CHICAGO 10 CALUMET HEIGHTS 10 EAST SIDE 10 SOUTH CHICAGO | Unverified Unverified Partially Verified Partially Verified | | - |
| 26-05-105-034-0000 26-06-422-002-0000 26-18-205-032-0000 26-05-106-010-0000 26-30-306-021-0000 | 8926 S MACKINAW AVE 2917 E 94TH ST 10716 S BUFFALO AVE 8927 S MACKINAW AVE 2942 E 127TH ST | Owned by City - | RS-2 M1-2 RS-2 RS-2 RS-2 | 10 SOUTH CHICAGO 10 CALUMET HEIGHTS 10 EAST SIDE 10 SOUTH CHICAGO 10 SOUTH DEERING | Unverified Unverified Partially Verified Partially Verified Unverified | | |
| 26-05-105-034-0000 26-06-422-002-0000 26-18-205-032-0000 26-05-106-010-0000 26-30-306-021-0000 26-05-103-025-0000 | 8926 S MACKINAW AVE 2917 E 94TH ST 10716 S BUFFALO AVE 8927 S MACKINAW AVE 2942 E 127TH ST 8804 S MACKINAW AVE | Owned by City - | RS-2 M1-2 RS-2 RS-2 RS-2 RS-2 | 10 SOUTH CHICAGO 10 CALUMET HEIGHTS 10 EAST SIDE 10 SOUTH CHICAGO 10 SOUTH DEERING 10 SOUTH CHICAGO | Unverified Unverified Partially Verified Partially Verified Unverified Unverified | | |
| 26-05-105-034-0000 26-06-422-002-0000 26-18-205-032-0000 26-05-106-010-0000 26-30-306-021-0000 | 8926 S MACKINAW AVE 2917 E 94TH ST 10716 S BUFFALO AVE 8927 S MACKINAW AVE 2942 E 127TH ST | Owned by City - | RS-2 M1-2 RS-2 RS-2 RS-2 | 10 SOUTH CHICAGO 10 CALUMET HEIGHTS 10 EAST SIDE 10 SOUTH CHICAGO 10 SOUTH DEERING | Unverified Unverified Partially Verified Partially Verified Unverified | | |
| 26-05-105-034-0000 26-06-422-002-0000 26-18-205-032-0000 26-05-106-010-0000 26-30-306-021-0000 26-05-103-025-0000 25-13-205-025-0000 | 8926 S MACKINAW AVE 2917 E 94TH ST 10716 S BUFFALO AVE 8927 S MACKINAW AVE 2942 E 127TH ST 8804 S MACKINAW AVE 10706 S TORRENCE AVE | Owned by City - | RS-2 M1-2 RS-2 RS-2 RS-2 RS-2 C1-1 | 10 SOUTH CHICAGO 10 CALUMET HEIGHTS 10 EAST SIDE 10 SOUTH CHICAGO 10 SOUTH DEERING 10 SOUTH CHICAGO 10 SOUTH DEERING | Unverified Unverified Partially Verified Partially Verified Unverified Unverified Unverified Unverified | | |
| 26-05-105-034-0000 26-06-422-002-0000 26-18-205-032-0000 26-05-106-010-0000 26-03-306-021-0000 26-05-103-025-0000 25-13-206-026-0000 26-06-413-033-0000 | 8926 S MACKINAW AVE 2917 E 94TH ST 10716 S BUFFALO AVE 8927 S MACKINAW AVE 2942 E 127TH ST 8804 S MACKINAW AVE 10706 S TORRENCE AVE 3214 E 93RD ST | Owned by City - | RS-2 M1-2 RS-2 RS-2 RS-2 RS-2 C1-1 B2-2 | 10 SOUTH CHICAGO 10 CALUMET HEIGHTS 10 EAST SIDE 10 SOUTH CHICAGO 10 SOUTH CHICAGO 10 SOUTH CHICAGO 10 SOUTH DEERING 10 SOUTH CHICAGO 10 SOUTH CHICAGO | Unverified Unverified Partially Verified Partially Verified Unverified Unverified Unverified Unverified Partially Verified | | |
| 26-05-105-034-0000 26-06-422-002-0000 26-18-205-032-0000 26-05-106-010-0000 26-03-306-021-0000 26-03-103-025-0000 25-13-206-026-0000 26-06-413-033-0000 26-05-103-032-0000 | 8926 S MACKINAW AVE 2917 E 94TH ST 10716 S BUFFALO AVE 8927 S MACKINAW AVE 2942 E 127TH ST 8804 S MACKINAW AVE 10706 S TORRENCE AVE 3214 E 93RD ST 8826 S MACKINAW AVE 8615 S BALTIMORE AVE 8458 S BUFFALO AVE | Owned by City | RS-2 M1-2 RS-2 RS-2 RS-2 C1-1 B2-2 RS-2 RS-3 RT-4 | 10 SOUTH CHICAGO 10 CALUMET HEIGHTS 10 EAST SIDE 10 SOUTH CHICAGO 10 SOUTH DEERING 10 SOUTH CHICAGO 10 SOUTH DEERING 10 SOUTH DEERING 10 SOUTH CHICAGO 10 SOUTH CHICAGO | Unverified Unverified Partially Verified Partially Verified Unverified | | |
| 26-05-105-034-0000 26-06-422-002-0000 26-08-205-032-0000 26-05-106-010-0000 26-30-306-021-0000 25-31-206-026-0000 25-31-206-026-0000 26-06-413-033-0000 26-05-103-032-0000 21-31-428-006-0000 21-32-05-05-0000 21-32-05-05-00000 21-32-05-05-00000 | 8926 S MACKINAW AVE 2917 E 94TH ST 10716 S BUFFALO AVE 8927 S MACKINAW AVE 2942 E 127TH ST 8804 S MACKINAW AVE 10706 S TORRENCE AVE 3214 E 93RD ST 8826 S MACKINAW AVE 8615 S BALTIMORE AVE 8458 S BUFFALO AVE 8817 S HOUSTON AVE | Owned by City | RS-2 M1-2 RS-2 RS-2 RS-2 C1-1 B2-2 RS-2 RS-3 RT-4 RS-3 | 10 SOUTH CHICAGO 10 CALUMET HEIGHTS 10 EAST SIDE 10 SOUTH CHICAGO | Unverified Unverified Partially Verified Partially Verified Unverified Unverified Unverified Partially Verified Unverified Unverified Unverified Unverified Unverified Unverified Unverified Unverified | | |
| 26-05-105-034-0000 26-06-422-002-0000 26-18-205-032-0000 26-05-106-010-0000 26-30-306-021-0000 25-13-206-026-0000 25-13-206-026-0000 25-05-103-032-0000 21-31-428-006-0000 21-31-428-006-0000 21-32-205-045-00000 26-06-211-007-00000 26-30-400-031-0000 | 8926 S MACKINAW AVE 2917 E 94TH ST 10716 S BUFFALO AVE 8927 S MACKINAW AVE 2942 E 127TH ST 8804 S MACKINAW AVE 10706 S TORRENCE AVE 3214 E 93RD ST 8826 S MACKINAW AVE 8615 S BALTIMORE AVE 8458 S BUFFALO AVE 8458 S BUFFALO AVE 8417 S HOUSTON AVE 3028 E 127TH ST | Owned by City | RS-2 M1-2 RS-2 RS-2 RS-2 RS-2 C1-1 B2-2 RS-2 RS-3 RT-4 RS-3 RS-2 | 10 SOUTH CHICAGO 10 CALUMET HEIGHTS 10 EAST SIDE 10 SOUTH CHICAGO 10 SOUTH DEERING 10 SOUTH CHICAGO | Unverified Unverified Partially Verified Partially Verified Unverified Unverified Unverified Unverified Unverified Unverified Unverified Unverified Unverified Partially Verified Partially Verified | | |
| 26-05-105-034-0000 26-06-422-002-0000 26-18-205-932-0000 26-05-106-010-0000 26-30-306-021-0000 26-05-103-025-0000 25-13-206-026-0000 26-06-413-033-0000 26-05-103-032-0000 21-31-248-006-0000 21-32-205-045-0000 26-06-211-007-00000 26-30-400-031-00000 26-06-216-038-00000 | 8926 S MACKINAW AVE 2917 E 94TH ST 10716 S BUFFALO AVE 8927 S MACKINAW AVE 2942 E 127TH ST 8804 S MACKINAW AVE 10706 S TORRENCE AVE 3214 E 93RD ST 8826 S MACKINAW AVE 8615 S BALTIMORE AVE 8458 S BUFFALO AVE 8817 S HOUSTON AVE 3028 E 127TH ST 8952 S COMMERCIAL AVE | Owned by City | RS-2 M1-2 RS-2 RS-2 RS-2 RS-2 C1-1 B2-2 RS-2 RS-3 RT-4 RS-3 RS-2 B1-2 | 10 SOUTH CHICAGO 10 CALUMET HEIGHTS 10 EAST SIDE 10 SOUTH CHICAGO 10 SOUTH DEERING 10 SOUTH CHICAGO | Unverified Unverified Partially Verified Partially Verified Unverified | | |
| 26-05-105-034-0000 26-06-422-002-0000 26-18-205-032-0000 26-05-106-010-0000 26-30-306-021-0000 25-31-206-025-0000 25-31-206-026-0000 26-06-413-033-0000 26-05-103-032-0000 21-31-428-006-0000 21-31-428-006-0000 26-30-400-031-0000 26-30-400-031-0000 26-06-211-007-0000 26-06-216-038-0000 26-05-103-029-0000 | 8926 S MACKINAW AVE 2917 E 94TH ST 10716 S BUFFALO AVE 8927 S MACKINAW AVE 2942 E 127TH ST 8804 S MACKINAW AVE 10706 S TORRENCE AVE 3214 E 93RD ST 8826 S MACKINAW AVE 8615 S BALTIMORE AVE 8458 S BUFFALO AVE 8817 S HOUSTON AVE 3028 E 127TH ST 9952 S COMMERCIAL AVE 8820 S MACKINAW AVE | Owned by City | RS-2 M1-2 RS-2 RS-2 RS-2 C1-1 B2-2 RS-2 RS-3 RT-4 RS-3 RS-2 B1-2 RS-2 | 10 SOUTH CHICAGO 10 CALUMET HEIGHTS 10 EAST SIDE 10 SOUTH CHICAGO | Unverified Unverified Partially Verified Partially Verified Unverified | | |
| 26-05-105-034-0000 26-06-422-002-0000 26-18-205-032-0000 26-05-106-010-0000 26-30-306-021-0000 25-13-206-026-0000 25-13-206-026-0000 25-03-103-0000 25-03-103-0000 21-31-428-006-0000 21-31-428-006-0000 21-32-205-045-0000 26-06-211-007-0000 26-06-216-038-0000 26-06-216-038-00000 26-05-103-029-0000 26-18-211-011-0000 | 8926 S MACKINAW AVE 2917 E 94TH ST 10716 S BUFFALO AVE 8927 S MACKINAW AVE 2942 E 127TH ST 8804 S MACKINAW AVE 10706 S TORRENCE AVE 3214 E 93RD ST 8826 S MACKINAW AVE 8615 S BALTIMORE AVE 8458 S BUFFALO AVE 8458 S BUFFALO AVE 8317 S HOUSTON AVE 3028 E 127TH ST 8952 S COMMERCIAL AVE 8820 S MACKINAW AVE 10825 S BURLEY AVE | Owned by City | RS-2 M1-2 RS-2 RS-2 RS-2 RS-2 C1-1 B2-2 RS-3 RT-4 RS-3 RS-2 B1-2 RS-2 M1-2 | 10 SOUTH CHICAGO 10 CALUMET HEIGHTS 10 EAST SIDE 10 SOUTH CHICAGO 10 SOUTH DEERING 10 SOUTH CHICAGO 10 FAST SIDE | Unverified Unverified Partially Verified Partially Verified Unverified | | |
| 26-05-105-034-0000 26-06-422-002-0000 26-18-205-932-0000 26-05-106-010-0000 26-30-306-021-0000 25-13-206-026-0000 25-13-206-026-0000 25-05-103-032-0000 21-31-248-006-0000 21-32-205-045-0000 26-06-211-007-0000 26-06-216-038-0000 26-05-103-032-0000 21-35-205-045-0000 26-05-1101-0000 26-05-1101-0000 26-05-1101-0000 26-08-117-001-0000 | 8926 S MACKINAW AVE 2917 E 94TH ST 10716 S BUFFALO AVE 8927 S MACKINAW AVE 2942 E 127TH ST 8804 S MACKINAW AVE 10706 S TORRENCE AVE 3214 E 93RD ST 8826 S MACKINAW AVE 8615 S BALTIMORE AVE 8458 S BUFFALO AVE 8817 S HOUSTON AVE 3028 E 127TH ST 8952 S COMMERCIAL AVE 8820 S MACKINAW AVE 100325 S BURLEY AVE 10049 S EWING AVE | Owned by City | RS-2 M1-2 RS-2 RS-2 RS-2 RS-2 C1-1 B2-2 RS-2 RS-3 RT-4 RS-3 RS-2 B1-2 RS-2 M1-2 | 10 SOUTH CHICAGO 10 CALUMET HEIGHTS 10 EAST SIDE 10 SOUTH CHICAGO 10 SOUTH DEERING 10 SOUTH CHICAGO 10 EAST SIDE | Unverified Unverified Partially Verified Partially Verified Unverified | | |
| 26-05-105-034-0000 26-06-422-002-0000 26-18-205-032-0000 26-05-106-010-0000 26-30-306-021-0000 25-31-206-025-0000 25-31-206-026-0000 26-06-413-033-0000 26-06-103-032-0000 21-31-428-006-0000 21-31-428-006-0000 21-32-05-045-0000 26-06-211-007-0000 26-30-400-031-0000 26-06-210-3029-0000 26-18-211-011-0000 26-08-117-001-0000 26-08-117-001-0000 26-08-117-001-0000 26-08-117-001-0000 26-08-117-001-0000 26-08-117-001-0000 | 8926 S MACKINAW AVE 2917 E 94TH ST 10716 S BUFFALO AVE 8927 S MACKINAW AVE 2942 E 127TH ST 8804 S MACKINAW AVE 10706 S TORRENCE AVE 3214 E 93RD ST 8826 S MACKINAW AVE 8615 S BALTIMORE AVE 8815 S BALTIMORE AVE 8817 S HOUSTON AVE 3028 E 127TH ST 9052 S COMMERCIAL AVE 8820 S MACKINAW AVE 10825 S BURLEY AVE 10049 S EWING AVE 8928 S MACKINAW AVE | Owned by City | RS-2 M1-2 RS-2 RS-2 RS-2 RS-2 RS-2 RS-3 RT-4 RS-3 RS-3 RS-2 RS-2 RS-2 RS-2 RS-2 RS-2 RS-2 RS-2 | 10 SOUTH CHICAGO 10 CALUMET HEIGHTS 10 EAST SIDE 10 SOUTH CHICAGO 10 SOUTH DEERING 10 SOUTH CHICAGO 10 FAST SIDE 10 EAST SIDE 10 SOUTH CHICAGO | Unverified Unverified Partially Verified Partially Verified Unverified | | |
| 26-05-105-034-0000 26-06-422-002-0000 26-18-205-932-0000 26-05-106-010-0000 26-30-306-021-0000 25-13-206-026-0000 25-13-206-026-0000 25-05-103-032-0000 21-31-248-006-0000 21-32-205-045-0000 26-06-211-007-0000 26-06-216-038-0000 26-05-103-032-0000 21-35-205-045-0000 26-05-1101-0000 26-05-1101-0000 26-05-1101-0000 26-08-117-001-0000 | 8926 S MACKINAW AVE 2917 E 94TH ST 10716 S BUFFALO AVE 8927 S MACKINAW AVE 2942 E 127TH ST 8804 S MACKINAW AVE 10706 S TORRENCE AVE 3214 E 93RD ST 8826 S MACKINAW AVE 8615 S BALTIMORE AVE 8458 S BUFFALO AVE 8817 S HOUSTON AVE 3028 E 127TH ST 8952 S COMMERCIAL AVE 8820 S MACKINAW AVE 100325 S BURLEY AVE 10049 S EWING AVE | Owned by City | RS-2 M1-2 RS-2 RS-2 RS-2 RS-2 C1-1 B2-2 RS-2 RS-3 RT-4 RS-3 RS-2 B1-2 RS-2 M1-2 | 10 SOUTH CHICAGO 10 CALUMET HEIGHTS 10 EAST SIDE 10 SOUTH CHICAGO 10 SOUTH DEERING 10 SOUTH CHICAGO 10 EAST SIDE | Unverified Unverified Partially Verified Partially Verified Unverified | | |
| 26-05-105-034-0000 26-06-422-002-0000 26-18-205-032-0000 26-05-106-010-0000 26-30-306-021-0000 25-13-206-026-0000 25-13-206-026-0000 25-13-206-026-0000 21-31-428-006-0000 21-31-428-006-0000 21-31-205-045-0000 26-05-110-107-0000 26-05-110-107-0000 26-05-110-10000 26-05-110-10000 26-05-110-10000 26-05-110-10000 26-05-110-10000 26-05-1105-035-0000 26-05-115-035-0000 | 8926 S MACKINAW AVE 2917 E 94TH ST 10716 S BUFFALO AVE 8927 S MACKINAW AVE 2942 E 127TH ST 8804 S MACKINAW AVE 10706 S TORRENCE AVE 3214 E 93RD ST 8826 S MACKINAW AVE 8615 S BALTIMORE AVE 8438 S BUFFALO AVE 8438 S BUFFALO AVE 8438 S EUFFALO AVE 8438 S EUFFALO AVE 8817 S HOUSTON AVE 3028 E 127TH ST 8952 S COMMERCIAL AVE 8820 S MACKINAW AVE 10825 S BURLEY AVE 10049 S EWING AVE 10112 S COMMERCIAL AVE | Owned by City | RS-2 M1-2 RS-2 RS-2 RS-2 RS-2 C1-1 B2-2 RS-3 RS-3 RS-3 RS-3 RS-2 B1-2 M1-2 M1-1 RS-2 | 10 SOUTH CHICAGO 10 CALUMET HEIGHTS 10 EAST SIDE 10 SOUTH CHICAGO 10 SOUTH DEERING 10 SOUTH CHICAGO | Unverified Unverified Partially Verified Partially Verified Unverified | | |
| 26-05-105-034-0000 26-06-422-002-0000 26-18-205-032-0000 26-05-106-010-0000 26-30-306-021-0000 25-03-306-021-0000 25-13-206-026-0000 25-06-413-033-0000 25-05-103-032-0000 21-31-428-006-0000 21-31-2295-045-0000 26-06-211-007-0000 26-06-216-038-0000 26-06-216-038-0000 26-08-117-001-0000 26-08-117-001-0000 26-08-117-001-0000 26-08-117-001-0000 26-07-164-005-0000 21-31-412-004-0000 26-06-210-026-0000 26-05-100-020-0000 | 8926 S MACKINAW AVE 2917 E 94TH ST 10716 S BUFFALO AVE 8927 S MACKINAW AVE 2942 E 127TH ST 8804 S MACKINAW AVE 10706 S TORRENCE AVE 3214 E 93RD ST 8826 S MACKINAW AVE 8615 S BALTIMORE AVE 8438 S BUFFALO AVE 8438 S BUFFALO AVE 8438 S BUFFALO AVE 8438 S EUFFALO AVE 8427 S HOUSTON AVE 10825 S COMMERCIAL AVE 8820 S MACKINAW AVE 10825 S BURLEY AVE 10049 S EWING AVE 10112 S COMMERCIAL AVE 8426 S BALTIMORE AVE 8426 S BALTIMORE AVE 8426 S BALTIMORE AVE 8426 S BALTIMORE AVE 84310 S HOUSTON AVE 8755 S BURLEY AVE | Owned by City | RS-2 M1-2 RS-2 RS-2 RS-2 RS-2 C1-1 B2-2 RS-3 RS-3 RS-3 RS-2 B1-2 M1-2 M1-1 RS-2 RS-2 RS-2 RS-2 RS-2 RS-2 RS-2 RS-2 | 10 SOUTH CHICAGO 10 CALUMET HEIGHTS 10 EAST SIDE 10 SOUTH CHICAGO 10 SOUTH DEERING 10 SOUTH CHICAGO | Unverified Unverified Partially Verified Partially Verified Unverified | | |
| 26-05-105-034-0000 26-06-422-002-0000 26-05-106-010-0000 26-05-106-010-0000 26-30-306-021-0000 25-31-206-026-0000 25-13-206-026-0000 25-13-206-026-0000 26-06-413-033-0000 26-05-103-032-0000 21-31-428-006-0000 21-31-428-006-0000 26-06-211-007-0000 26-06-216-038-0000 26-05-103-029-0000 26-103-029-0000 26-05-105-035-00000 26-05-105-035-00000 26-05-105-035-00000 26-05-105-035-00000 26-05-105-035-00000 26-05-105-035-00000 26-05-100-020-00000 21-31-412-004-00000 26-05-100-020-0000000000000000000000000000 | 8926 S MACKINAW AVE 2917 E 94TH ST 10716 S BUFFALO AVE 8927 S MACKINAW AVE 2942 E 127TH ST 8804 S MACKINAW AVE 10706 S TORRENCE AVE 3214 E 93RD ST 8826 S MACKINAW AVE 8615 S BALTIMORE AVE 8458 S BUFFALO AVE 8817 S HOUSTON AVE 3028 E 127TH ST 8925 S COMMERCIAL AVE 8820 S MACKINAW AVE 10825 S BURLEY AVE 10049 S EWING AVE 8928 S MACKINAW AVE 10112 S COMMERCIAL AVE 8810 S HOUSTON AVE 8928 S HACKINAW AVE 10112 S COMMERCIAL AVE 8810 S HOUSTON AVE | Owned by City | RS-2 M1-2 RS-2 RS-2 RS-2 RS-2 C1-1 RS-2 RS-2 RS-3 RS-2 RS-3 RS-2 RS-2 RS-2 RS-2 RS-2 RS-2 RS-2 RS-2 | 10 SOUTH CHICAGO 10 CALUMET HEIGHTS 10 EAST SIDE 10 SOUTH CHICAGO 10 EAST SIDE 10 SOUTH CHICAGO | Unverified Unverified Partially Verified Partially Verified Unverified | | |
| 26-05-105-034-0000 26-06-422-002-0000 26-18-205-032-0000 26-05-106-010-0000 26-30-306-021-0000 25-31-3206-025-0000 25-13-206-025-0000 25-13-206-026-0000 21-31-428-006-0000 21-31-428-006-0000 26-31-007-0000 26-30-400-031-0000 26-06-211-007-0000 26-08-110-0000 26-08-110-0000 26-08-110-0000 26-08-110-0000 26-08-110-0000 26-08-111-001-0000 26-08-111-001-0000 26-08-111-001-0000 26-08-111-001-0000 26-08-111-001-0000 26-08-100-00000 21-31-412-004-0000 26-08-100-020-0000 26-08-100-020-00000 21-31-412-7029-00000 26-08-100-0000000000000000000000000000000 | 8926 S MACKINAW AVE 2917 E 94TH ST 10716 S BUFFALO AVE 8927 S MACKINAW AVE 2942 E 127TH ST 8804 S MACKINAW AVE 10706 S TORRENCE AVE 3214 E 93RD ST 8226 S MACKINAW AVE 8615 S BALTIMORE AVE 8458 S BUFFALO AVE 8417 S HOUSTON AVE 8028 E 127TH ST 8952 S COMMERCIAL AVE 8820 S MACKINAW AVE 10825 S BURLEY AVE 10049 S EWING AVE 8928 S MACKINAW AVE 10112 S COMMERCIAL AVE 8828 S BALTIMORE AVE 8928 S MACKINAW AVE 10112 S COMMERCIAL AVE 88210 S HOUSTON AVE 8928 S MACKINAW AVE 10112 S COMMERCIAL AVE 8826 S BALTIMORE AVE 8810 S HOUSTON AVE 8755 S BURLEY AVE 8630 S BALTIMORE AVE 8830 S BALTIMORE AVE | Owned by City | RS-2 M1-2 RS-2 RS-2 RS-2 RS-2 RS-2 C1-1 B2-2 RS-3 RT-4 RS-3 RS-2 M1-2 M1-2 M1-2 RS-3 RS-2 RS-2 RS-3 RS-2 RS-2 RS-2 RS-3 RS-2 RS-2 RS-2 RS-2 RS-2 RS-2 RS-3 RS-2 RS-2 RS-3 RS-2 RS-2 RS-3 RS-2 RS-3 RS-2 RS-2 RS-3 RS-2 RS-3 RS-2 RS-3 RS-2 RS-3 RS-2 RS-3 RS-2 RS-3 RS-2 RS-3 RS-2 RS-3 RS-2 RS-3 RS-2 RS-3 RS-2 RS-3 RS-2 RS-3 RS-2 RS-3 RS-2 RS-3 RS-2 RS-3 RS-2 RS-3 RS-2 RS-3 RS-2 RS-3 RS-2 RS-3 RS-2 RS-3 RS-2 RS-3 RS-2 RS-3 RS-3 RS-3 RS-3 RS-3 RS-3 RS-3 RS-3 | 10 SOUTH CHICAGO 10 CALUMET HEIGHTS 10 EAST SIDE 10 SOUTH CHICAGO 10 SOUTH DEERING 10 SOUTH CHICAGO | Unverified Unverified Partially Verified Partially Verified Unverified Dartially Verified | | |
| 26-05-105-034-0000 26-06-422-002-0000 26-18-205-032-0000 26-05-106-010-0000 26-30-306-021-0000 25-13-206-026-0000 25-13-206-026-0000 25-13-206-026-0000 25-06-213-032-0000 21-31-428-006-0000 21-31-228-045-0000 26-06-211-007-0000 26-06-216-038-0000 26-06-216-038-0000 26-08-117-001-0000 26-08-117-001-0000 26-08-117-001-0000 26-08-117-001-0000 26-08-117-001-0000 21-31-412-004-0000 21-31-412-004-0000 21-31-412-004-0000 21-31-412-004-0000 21-31-412-004-0000 21-31-412-004-0000 21-31-412-004-0000 21-31-412-004-0000 21-31-412-004-0000 21-31-412-004-0000 21-31-412-004-0000 21-31-412-004-0000 21-31-412-103-030-0000 21-31-412-103-030-0000 | 8926 S MACKINAW AVE 2917 E 94TH ST 10716 S BUFFALO AVE 8927 S MACKINAW AVE 2942 E 127TH ST 8804 S MACKINAW AVE 10706 S TORRENCE AVE 3214 E 93RD ST 8826 S MACKINAW AVE 8615 S BALTIMORE AVE 8438 S BUFFALO AVE 8438 S BUFFALO AVE 8438 S BUFFALO AVE 8438 S BUFFALO AVE 8437 S HOUSTON AVE 10825 COMMERCIAL AVE 8820 S MACKINAW AVE 10825 S BURLEY AVE 10049 S EWING AVE 10112 S COMMERCIAL AVE 8426 S BALTIMORE AVE 8426 S BALTIMORE AVE 8430 S HOUSTON AVE 8426 S BALTIMORE AVE 8430 S BUFSON AVE 8530 S BULLEY AVE 8630 S BALTIMORE AVE 8630 S BALTIMORE AVE 8630 S BALTIMORE AVE 8632 S BACKINAW AVE | Owned by City | RS-2 M1-2 RS-2 RS-2 RS-2 RS-2 C1-1 B2-2 RS-3 RS-3 RS-3 RS-2 B1-2 M1-2 M1-1 RS-2 RS-2 RS-3 RS-2 RS-3 RS-2 RS-3 RS-2 RS-2 RS-3 RS-2 RS-2 RS-2 RS-2 RS-2 RS-2 RS-2 RS-2 | 10 SOUTH CHICAGO 10 CALUMET HEIGHTS 10 EAST SIDE 10 SOUTH CHICAGO 10 SOUTH DEERING 10 SOUTH CHICAGO | Unverified Unverified Partially Verified Partially Verified Unverified Partially Verified Unverified Unverified | | |
| 26-05-105-034-0000 26-06-422-002-0000 26-05-106-010-0000 26-05-106-010-0000 26-05-106-010-0000 25-103-025-0000 25-103-025-0000 25-13-206-026-0000 26-06-13-033-0000 26-05-103-032-0000 21-31-428-006-0000 21-31-428-006-0000 26-06-211-007-0000 26-06-211-007-0000 26-05-103-029-0000 26-105-103-029-0000 26-105-105-035-0000 26-05-105-035-0000 26-05-105-035-0000 26-05-100-020-0000 26-05-100-020-0000 26-05-100-020-0000 26-05-106-009-00000 26-05-106-009-00000 26-05-106-009-00000 26-05-106-009-00000 26-05-108-00000000000000000000000000000000 | 8926 S MACKINAW AVE 2917 E 94TH ST 10716 S BUFFALO AVE 8927 S MACKINAW AVE 2942 E 127TH ST 8804 S MACKINAW AVE 10706 S TORRENCE AVE 3214 E 93RD ST 8826 S MACKINAW AVE 8615 S BALTIMORE AVE 8458 S BUFFALO AVE 8817 S HOUSTON AVE 3028 E 127TH ST 8925 S COMMERCIAL AVE 8820 S MACKINAW AVE 10825 S BURLEY AVE 10049 S EWING AVE 8928 S MACKINAW AVE 81015 S HOUSTON AVE 8928 S MACKINAW AVE 8928 S MACKINAW AVE 8928 S MACKINAW AVE 8930 S BALTIMORE AVE 8810 S HOUSTON AVE 88755 S BURLEY AVE 88630 S BALTIMORE AVE 8925 S MACKINAW AVE | Owned by City | RS-2 M1-2 RS-2 RS-2 RS-2 RS-2 C1-1 BS-2 RS-3 RS-2 RS-3 RS-2 RS-2 RS-2 RS-2 RS-2 RS-3 RS-2 RS-3 RS-2 RS-3 RS-2 RS-3 RS-2 RS-3 RS-2 RS-3 RS-2 RS-3 RS-2 RS-3 RS-2 RS-3 RS-2 RS-3 RS-2 RS-3 RS-2 RS-3 RS-2 RS-3 RS-2 RS-3 RS-2 RS-3 RS-2 RS-3 RS-2 RS-3 RS-2 RS-3 RS-3 RS-2 RS-3 RS-3 RS-3 RS-3 RS-3 RS-3 RS-3 RS-3 | 10 SOUTH CHICAGO 10 CALUMET HEIGHTS 10 EAST SIDE 10 SOUTH CHICAGO 10 EAST SIDE 10 EAST SIDE 10 SOUTH CHICAGO | Unverified Unverified Partially Verified Partially Verified Unverified | | |
| 26-05-105-034-0000 26-06-422-002-0000 26-18-205-032-0000 26-05-106-010-0000 26-30-306-021-0000 25-31-3206-025-0000 25-13-206-025-0000 25-13-206-026-0000 21-31-428-006-0000 21-31-428-006-0000 21-31-428-006-0000 26-05-101-007-0000 26-06-211-007-0000 26-08-11-007-0000 26-08-11-007-0000 26-08-110-007-0000 26-08-117-001-0000 26-08-117-001-0000 26-05-105-035-0000 26-05-100-0000 21-31-412-004-0000 26-05-100-020-0000 26-05-100-020-0000 26-05-100-020-0000 26-05-100-0000000 26-05-100-0000000000000000000000000000000 | 8926 S MACKINAW AVE 2917 E 94TH ST 10716 S BUFFALO AVE 8927 S MACKINAW AVE 2942 E 127TH ST 8804 S MACKINAW AVE 10706 S TORRENCE AVE 3214 E 93RD ST 8226 S MACKINAW AVE 8615 S BALTIMORE AVE 8415 S BALTIMORE AVE 8458 S BUFFALO AVE 8458 S BUFFALO AVE 8458 S BUFFALO AVE 8450 S MACKINAW AVE 10328 E 127TH ST 8952 S COMMERCIAL AVE 8820 S MACKINAW AVE 10325 S BURLEY AVE 10049 S EWING AVE 8928 S MACKINAW AVE 10112 S COMMERCIAL AVE 8426 S BALTIMORE AVE 84310 S HOUSTON AVE 85755 S BURLEY AVE 8630 S BALTIMORE AVE 8630 S BALTIMORE AVE 8630 S BALTIMORE AVE 8630 S BALTIMORE AVE 8632 S MACKINAW AVE | Owned by City | RS-2 M1-2 RS-2 RS-2 RS-2 RS-2 RS-2 RS-3 RT-4 RS-3 RS-2 B1-2 M1-2 M1-2 M1-2 RS-3 RS-2 RS-2 RS-2 RS-2 RS-2 RS-2 RS-2 RS-2 | 10 SOUTH CHICAGO 10 CALUMET HEIGHTS 10 EAST SIDE 10 SOUTH CHICAGO | Unverified Unverified Partially Verified Partially Verified Unverified | | |
| 26-05-105-034-0000 26-06-422-002-0000 26-18-205-032-0000 26-05-106-010-0000 26-30-306-021-0000 25-03-306-021-0000 25-13-206-026-0000 25-13-206-026-0000 25-06-13-032-0000 21-31-428-006-0000 21-31-2295-045-0000 26-06-211-007-0000 26-06-216-038-0000 26-06-216-038-0000 26-08-117-001-0000 26-08-117-001-0000 26-08-117-001-0000 26-08-117-001-0000 21-31-412-004-0000 21-31-412-004-0000 21-31-412-004-0000 21-31-412-009-0000 21-31-412-009-0000 21-31-412-009-0000 21-31-412-009-0000 21-31-412-009-0000 21-31-412-009-0000 21-31-412-009-0000 21-31-412-009-0000 21-31-412-009-0000 21-31-412-009-0000 21-31-412-009-0000 21-31-412-009-0000 21-31-412-009-0000 21-31-412-009-0000 21-31-412-009-0000 21-31-412-009-0000 | 8926 S MACKINAW AVE 2917 E 94TH ST 10716 S BUFFALO AVE 8927 S MACKINAW AVE 2942 E 127TH ST 8804 S MACKINAW AVE 10706 S TORRENCE AVE 3214 E 93RD ST 8826 S MACKINAW AVE 8615 S BALTIMORE AVE 8458 S BUFFALO AVE 8458 S BUFFALO AVE 8458 S BUFFALO AVE 8458 S BUFFALO AVE 8425 S BULEY AVE 10825 S COMMERCIAL AVE 8820 S MACKINAW AVE 10825 S BURLEY AVE 10112 S COMMERCIAL AVE 8426 S BALTIMORE AVE 8426 S BALTIMORE AVE 8426 S BALTIMORE AVE 8426 S BALTIMORE AVE 8430 S HOLDSTON AVE 8530 S BALTIMORE AVE 8530 S BALTIMORE AVE 8530 S BALTIMORE AVE 8532 S MACKINAW AVE 8630 S BALTIMORE AVE 8522 S MACKINAW AVE 8631 S HOLDSTON AVE 8632 S BALTIMORE AVE 8632 S BALTIMORE AVE 8632 S BALTIMORE AVE 8632 S MACKINAW AVE 86310 S HOLDSTON AVE 8632 S MACKINAW AVE 8632 S MACKINAW AVE | Owned by City | RS-2 M1-2 RS-2 RS-2 RS-2 RS-2 RS-2 C1-1 B2-2 RS-3 RS-3 RS-3 RS-2 B1-2 M1-2 M1-1 RS-2 RS-3 RS-2 RS-3 RS-2 RS-3 RS-2 RS-3 RS-2 RS-2 RS-3 RS-2 RS-2 RS-2 RS-2 RS-2 RS-2 RS-2 RS-2 | 10 SOUTH CHICAGO 10 CALUMET HEIGHTS 10 EAST SIDE 10 SOUTH CHICAGO 10 SOUTH DEERING 10 SOUTH CHICAGO | Unverified Unverified Partially Verified Partially Verified Unverified | | |
| 26-05-105-034-0000 26-06-422-002-0000 26-08-205-032-0000 26-05-106-010-0000 26-30-306-021-0000 25-30-306-021-0000 25-31-206-026-0000 26-06-413-033-0000 26-06-413-033-0000 21-31-428-006-0000 21-31-428-006-0000 21-31-428-006-0000 26-06-211-007-0000 26-06-211-007-0000 26-06-210-0000 26-05-103-029-0000 26-18-211-011-0000 26-05-105-035-0000 26-05-100-0000 21-31-412-004-0000 26-05-100-0000 26-05-106-009-0000 26-05-106-009-0000 26-05-106-009-0000 26-05-103-030-0000 26-05-103-030-0000 26-05-103-030-0000 26-05-103-030-0000 26-05-103-030-0000 26-05-103-030-0000 26-05-103-030-0000 26-05-103-030-0000 26-05-103-030-0000 26-05-103-030-0000 26-05-103-030-0000 26-05-100-00000 26-05-100-00000 26-05-100-00000000 26-05-100-0000000000000000000000000000000 | 8926 S MACKINAW AVE 2917 E 94TH ST 10716 S BUFFALO AVE 8927 S MACKINAW AVE 2942 E 127TH ST 8804 S MACKINAW AVE 10706 S TORRENCE AVE 3214 E 93RD ST 8826 S MACKINAW AVE 8615 S BALTIMORE AVE 8458 S BUFFALO AVE 8817 S HOUSTON AVE 8028 E 127TH ST 8925 S COMMERCIAL AVE 8820 S MACKINAW AVE 10825 S BURLEY AVE 10049 S EWING AVE 8928 S MACKINAW AVE 8928 S MACKINAW AVE 8928 S MACKINAW AVE 10112 S COMMERCIAL AVE 8810 S HOUSTON AVE 8925 S S WACKINAW AVE 8030 S BALTIMORE AVE 8925 S MACKINAW AVE 8925 S BURLEY AVE 8032 S BURLEY AVE | Owned by City | RS-2 M1-2 RS-2 RS-2 RS-2 RS-2 C1-1 B2-2 RS-3 RS-2 RS-3 RS-2 RS-2 M1-1 RS-2 RS-3 RS-2 RS-3 RS-3 RS-3 RS-3 RS-3 RS-3 RS-3 RS-3 | 10 SOUTH CHICAGO 10 CALUMET HEIGHTS 10 EAST SIDE 10 SOUTH CHICAGO 10 EAST SIDE 10 SOUTH CHICAGO | Unverified Unverified Partially Verified Partially Verified Unverified | | |
| 26-05-105-034-0000 26-06-422-002-0000 26-18-205-032-0000 26-05-106-010-0000 26-30-306-021-0000 25-05-103-025-0000 25-13-206-026-0000 25-13-206-026-0000 25-13-206-026-0000 21-31-428-006-0000 21-31-205-045-0000 26-06-211-007-0000 26-06-211-007-0000 26-06-211-007-0000 26-08-117-001-0000 26-08-117-001-0000 26-05-105-035-0000 26-05-105-035-0000 26-05-100-0000 21-31-412-004-0000 26-05-100-00000 26-05-100-00000 26-05-100-000000 26-05-100-0000000 26-05-100-0000000000000000000000000000000 | 8926 S MACKINAW AVE 2917 E 94TH ST 10716 S BUFFALO AVE 8927 S MACKINAW AVE 2942 E 127TH ST 8804 S MACKINAW AVE 10706 S TORRENCE AVE 3214 E 93RD ST 8826 S MACKINAW AVE 8615 S BALTIMORE AVE 8415 S BOLTFALO AVE 8817 S HOUSTON AVE 9028 E 127TH ST 8952 S COMMERCIAL AVE 8820 S MACKINAW AVE 10825 S BURLEY AVE 10049 S EWING AVE 8928 S MACKINAW AVE 10112 S COMMERCIAL AVE 8821 S HOUSTON AVE 8928 S MACKINAW AVE 10112 S COMMERCIAL AVE 8825 S BURLEY AVE 10049 S EWING AVE 8928 S MACKINAW AVE 10112 S COMMERCIAL AVE 8826 S BALTIMORE AVE 8827 S BURLEY AVE 8925 S MACKINAW AVE 8010 S BURLEY AVE 8020 S MACKINAW AVE 8010 E 127TH ST 10845 S BURLEY AVE 8023 S BURLEY AVE 8023 S BURLEY AVE 8023 S BURLEY AVE | Owned by City | RS-2 M1-2 RS-2 RS-2 RS-2 RS-2 RS-2 C1-1 B2-2 RS-3 RS-3 RS-3 RS-2 B1-2 M1-2 M1-1 RS-2 RS-3 RS-2 RS-3 RS-2 RS-3 RS-2 RS-3 RS-2 RS-2 RS-3 RS-2 RS-2 RS-2 RS-2 RS-2 RS-2 RS-2 RS-2 | 10 SOUTH CHICAGO 10 CALUMET HEIGHTS 10 EAST SIDE 10 SOUTH CHICAGO 10 SOUTH | Unverified Unverified Partially Verified Partially Verified Unverified | | |
| 26-05-105-034-0000 26-06-422-002-0000 26-08-205-032-0000 26-05-106-010-0000 26-30-306-021-0000 25-30-306-021-0000 25-31-206-026-0000 26-06-413-033-0000 26-06-413-033-0000 21-31-428-006-0000 21-31-428-006-0000 21-31-428-006-0000 26-06-211-007-0000 26-06-211-007-0000 26-06-210-0000 26-05-103-029-0000 26-18-211-011-0000 26-05-105-035-0000 26-05-100-0000 21-31-412-004-0000 26-05-100-0000 26-05-106-009-0000 26-05-106-009-0000 26-05-106-009-0000 26-05-103-030-0000 26-05-103-030-0000 26-05-103-030-0000 26-05-103-030-0000 26-05-103-030-0000 26-05-103-030-0000 26-05-103-030-0000 26-05-103-030-0000 26-05-103-030-0000 26-05-103-030-0000 26-05-103-030-0000 26-05-100-00000 26-05-100-00000 26-05-100-00000000 26-05-100-0000000000000000000000000000000 | 8926 S MACKINAW AVE 2917 E 94TH ST 10716 S BUFFALO AVE 8927 S MACKINAW AVE 2942 E 127TH ST 8804 S MACKINAW AVE 10706 S TORRENCE AVE 3214 E 93RD ST 8826 S MACKINAW AVE 8615 S BALTIMORE AVE 8458 S BUFFALO AVE 8817 S HOUSTON AVE 8028 E 127TH ST 8925 S COMMERCIAL AVE 8820 S MACKINAW AVE 10825 S BURLEY AVE 10049 S EWING AVE 8928 S MACKINAW AVE 8928 S MACKINAW AVE 8928 S MACKINAW AVE 10112 S COMMERCIAL AVE 8810 S HOUSTON AVE 8925 S S WACKINAW AVE 8030 S BALTIMORE AVE 8925 S MACKINAW AVE 8925 S BURLEY AVE 8032 S BURLEY AVE | Owned by City | RS-2 M1-2 RS-2 RS-2 RS-2 RS-2 RS-2 RS-3 RT-4 RS-3 RS-2 B1-2 M1-2 M1-1 RS-2 RS-2 RS-2 RS-3 RS-2 RS-2 RS-2 RS-2 RS-2 RS-2 RS-2 RS-2 | 10 SOUTH CHICAGO 10 CALUMET HEIGHTS 10 EAST SIDE 10 SOUTH CHICAGO 10 EAST SIDE 10 SOUTH CHICAGO | Unverified Unverified Partially Verified Partially Verified Unverified | | |
| 26-05-105-034-0000 26-06-422-002-0000 26-18-205-032-0000 26-30-106-010-0000 26-30-306-021-0000 25-30-306-021-0000 25-13-206-026-0000 25-13-206-026-0000 25-06-413-032-0000 21-31-428-006-0000 21-31-2205-045-0000 26-06-211-007-0000 26-06-216-038-0000 26-06-216-038-0000 26-08-117-001-0000 26-08-117-001-0000 26-08-117-001-0000 26-08-117-001-0000 26-05-100-06-0000 21-31-412-004-0000 21-31-412-004-0000 21-31-412-1011-0000 26-05-100-06-0000 21-31-1412-1011-0000 26-05-100-06-0000 26-05-100-06-0000 26-05-100-06-0000 26-05-100-06-0000 26-05-100-06-0000 26-05-100-06-0000 26-05-100-06-0000 26-05-100-06-0000 26-05-100-06-0000 26-05-100-06-0000 26-05-100-06-0000 26-05-100-06-0000 26-05-100-06-0000 26-05-100-06-0000 26-05-100-06-0000 26-05-100-06-0000 26-05-100-06-0000 26-05-00-0000 | 8926 S MACKINAW AVE 2917 E 94TH ST 10716 S BUFFALO AVE 8927 S MACKINAW AVE 2942 E 127TH ST 8804 S MACKINAW AVE 10706 S TORRENCE AVE 3214 E 93RD ST 8826 S MACKINAW AVE 8615 S BALTIMORE AVE 8415 S BUFFALO AVE 8415 S BUFFALO AVE 8417 S HOUSTON AVE 10825 S COMMERCIAL AVE 8820 S MACKINAW AVE 10825 S BURLEY AVE 10049 S EWING AVE 10112 S COMMERCIAL AVE 8426 S BALTIMORE AVE 8430 S HOUSTON AVE 8530 S BALTIMORE AVE 8530 S BALTIMORE AVE 8630 S BALTIMORE AVE 8630 S BALTIMORE AVE 8630 S BALTIMORE AVE 8632 S BARCKINAW AVE 8010 E 127TH ST 10845 S BURLEY AVE 10845 S BURLEY AVE 10829 S BURLEY AVE 8723 S BURLEY AVE 8723 S BURLEY AVE 8723 S BURLEY AVE | Owned by City | RS-2 M1-2 RS-2 RS-2 RS-2 RS-2 C1-1 B2-2 RS-3 RS-3 RS-3 RS-2 B1-2 M1-2 M1-1 RS-2 RS-3 RS-2 RS-3 RS-2 RS-2 RS-3 RS-2 RS-2 RS-3 RS-2 RS-3 RS-2 RS-2 RS-2 RS-3 RS-2 RS-2 RS-2 RS-2 RS-2 RS-2 RS-2 RS-2 | 10 SOUTH CHICAGO 10 CALUMET HEIGHTS 10 EAST SIDE 10 SOUTH CHICAGO 10 SOUTH DEERING 10 SOUTH CHICAGO | Unverified Partially Verified Partially Verified Unverified | | |
| 26-05-105-034-0000 26-06-422-002-0000 26-08-205-032-0000 26-05-106-010-0000 26-03-306-021-0000 25-03-306-021-0000 25-03-306-021-0000 25-13-206-026-0000 21-31-248-006-0000 21-31-428-006-0000 21-31-428-006-0000 21-31-428-006-0000 26-06-211-007-0000 26-06-211-007-0000 26-06-210-06-210-0000 26-05-103-029-0000 26-05-105-035-0000 26-05-100-0000 21-31-412-004-0000 26-05-100-0000 21-31-412-004-0000 26-05-106-009-0000 26-05-106-009-0000 26-05-106-009-0000 26-05-100-00000 26-05-100-00000 26-05-100-00000 26-05-100-000000 26-05-100-0000000000000000000000000000000 | 8926 S MACKINAW AVE 2917 E 94TH ST 10716 S BUFFALO AVE 8927 S MACKINAW AVE 2942 E 127TH ST 8804 S MACKINAW AVE 10706 S TORRENCE AVE 3214 E 93RD ST 8826 S MACKINAW AVE 8615 S BALTIMORE AVE 8458 S BUFFALO AVE 8817 S HOUSTON AVE 3028 E 127TH ST 8952 S COMMERCIAL AVE 8820 S MACKINAW AVE 10825 S BURLEY AVE 10049 S EWING AVE 8928 S MACKINAW AVE 81015 S COMMERCIAL AVE 8820 S MACKINAW AVE 10112 S COMMERCIAL AVE 8826 S BALTIMORE AVE 8810 S HOUSTON AVE 8928 S MACKINAW AVE 10112 S COMMERCIAL AVE 8826 S BALTIMORE AVE 8810 S HOUSTON AVE 8755 S BURLEY AVE 8030 S BALTIMORE AVE 8925 S MACKINAW AVE 8925 S BURLEY AVE 10845 S BURLEY AVE 10845 S BURLEY AVE 10829 S BURLEY AVE 10829 S BURLEY AVE 10829 S BURLEY AVE | Owned by City | RS-2 M1-2 RS-2 RS-2 RS-2 RS-2 C1-1 B2-2 RS-3 RS-2 RS-3 RS-2 M1-2 RS-2 RS-2 RS-3 RS-3 RS-3 RS-3 RS-3 RS-2 RS-3 RS-3 RS-2 RS-3 RS-2 RS-3 RS-2 RS-3 RS-2 RS-3 RS-2 RS-3 RS-2 RS-3 RS-2 RS-3 RS-2 RS-3 RS-2 RS-3 RS-2 RS-3 RS-2 RS-3 RS-2 RS-3 RS-2 RS-3 RS-2 RS-3 RS-2 RS-3 RS-2 RS-3 RS-2 RS-3 RS-2 RS-3 RS-2 RS-3 RS-2 RS-3 RS-2 RS-3 RS-2 RS-3 RS-2 RS-3 RS-2 RS-3 RS-2 RS-3 RS-3 RS-2 RS-3 RS-3 RS-3 RS-3 RS-3 RS-3 RS-3 RS-3 | 10 SOUTH CHICAGO 10 CALUMET HEIGHTS 10 EAST SIDE 10 SOUTH CHICAGO | Unverified Unverified Partially Verified Partially Verified Unverified | | |
| 26-05-105-034-0000 26-06-422-002-0000 26-18-205-032-0000 26-05-106-010-0000 26-30-306-021-0000 25-13-206-025-0000 25-13-206-026-0000 25-13-206-026-0000 21-31-428-006-0000 21-31-428-006-0000 21-31-428-006-0000 21-31-428-006-0000 26-06-211-007-0000 26-06-211-007-0000 26-06-210-038-0000 26-07-164-005-0000 26-07-164-005-0000 26-07-164-005-0000 26-05-100-0000 26-05-100-0000 26-05-100-00000 26-05-100-00000 26-05-100-00000 26-05-100-000000 26-05-100-0000000000000000000000000000000 | 8926 S MACKINAW AVE 2917 E 94TH ST 10716 S BUFFALO AVE 8927 S MACKINAW AVE 2942 E 127TH ST 8804 S MACKINAW AVE 10706 S TORRENCE AVE 3214 E 93RD ST 8826 S MACKINAW AVE 8615 S BALTIMORE AVE 8458 S BUFFALO AVE 8815 S BALTIMORE AVE 8458 S BUFFALO AVE 8820 S MACKINAW AVE 10825 S BURLEY AVE 10049 S EWING AVE 8928 S MACKINAW AVE 10112 S COMMERCIAL AVE 8820 S MACKINAW AVE 10112 S COMMERCIAL AVE 8810 S HOUSTON AVE 8928 S MACKINAW AVE 10112 S COMMERCIAL AVE 8810 S HOUSTON AVE 8755 S BURLEY AVE 8030 S BALTIMORE AVE 8810 S HOUSTON AVE 8725 S MACKINAW AVE 8031 S BALTIMORE AVE 8822 S MACKINAW AVE 8032 S BALTIMORE AVE 8822 S MACKINAW AVE 8032 S BALTIMORE AVE 8032 S BALTIMORE AVE 8032 S BALTIMORE AVE 8032 S BALTIMORE AVE 8032 S BURLEY AVE 10849 S BURLEY AVE 10829 S BURLEY AVE 10821 S BURLEY AVE 10822 S BURLEY AVE 10823 S BURLEY AVE 10823 S BURLEY AVE 10823 S BURLEY AVE | Owned by City | RS-2 M1-2 RS-2 RS-2 RS-2 RS-2 RS-2 C1-1 B2-2 RS-3 RS-2 RS-3 RS-2 M1-2 RS-2 RS-2 RS-3 RS-3 RS-3 RS-3 RS-3 RS-3 RS-3 RS-2 RS-2 RS-2 RS-2 RS-2 RS-2 RS-2 RS-3 RS-2 RS-2 RS-2 RS-3 RS-3 RS-3 RS-4 RS-2 RS-2 RS-3 RS-2 RS-3 RS-2 RS-3 RS-2 RS-3 RS-2 RS-3 RS-3 RS-3 RS-3 RS-2 RS-3 RS-3 RS-3 RS-3 RS-3 RS-3 RS-3 RS-3 | 10 SOUTH CHICAGO 10 CALUMET HEIGHTS 10 EAST SIDE 10 SOUTH CHICAGO | Unverified Unverified Partially Verified Partially Verified Unverified | | |
| 26-05-105-034-0000 26-06-422-002-0000 26-18-205-032-0000 26-05-106-010-0000 26-30-306-021-0000 25-30-306-021-0000 25-13-206-026-0000 25-13-206-026-0000 25-13-206-026-0000 21-31-428-006-0000 21-31-428-006-0000 21-31-205-045-0000 26-06-211-007-0000 26-06-211-007-0000 26-08-117-001-0000 26-08-117-001-0000 26-08-117-001-0000 26-05-105-035-0000 21-31-412-004-0000 26-05-100-0000 21-31-412-004-0000 26-05-100-0000 21-31-417-001-0000 26-05-100-00000 21-31-417-001-0000 26-05-100-00000 26-05-100-00000 26-05-100-000000 26-05-100-000000 26-05-100-000000 26-05-100-0000000 26-05-100-0000000000000000000000000000000 | 8926 S MACKINAW AVE 2917 E 94TH ST 10716 S BUFFALO AVE 8927 S MACKINAW AVE 2942 E 127TH ST 8804 S MACKINAW AVE 10706 S TORRENCE AVE 3214 E 93RD ST 8226 S MACKINAW AVE 10706 S TORRENCE AVE 3214 E 93RD ST 8226 S MACKINAW AVE 8615 S BALTIMORE AVE 8438 S BUFFALO AVE 8438 S BUFFALO AVE 8437 S HOUSTON AVE 10325 S COMMERCIAL AVE 8820 S MACKINAW AVE 10325 S BURLEY AVE 10049 S EWING AVE 8928 S MACKINAW AVE 10112 S COMMERCIAL AVE 8426 S BALTIMORE AVE 8430 S BURLEY AVE 8630 S BALTIMORE AVE 8630 S BURLEY AVE 8630 S BURLEY AVE 8630 S BURLEY AVE 8630 S BURLEY AVE 8723 S BURLEY AVE | Owned by City | RS-2 M1-2 RS-2 RS-2 RS-2 RS-2 RS-2 RS-3 RS-3 RS-3 RS-3 RS-2 M1-2 M1-1 RS-2 RS-3 RS-2 RS-2 RS-3 RS-2 RS-2 RS-3 RT-4 RS-3 RS-2 RS-2 RS-3 RT-4 RS-2 RS-2 RS-2 RS-2 RS-3 RT-4 RS-2 RS-2 RS-2 RS-2 RS-2 RS-2 RS-2 RS-2 | 10 SOUTH CHICAGO 10 CALUMET HEIGHTS 10 EAST SIDE 10 SOUTH CHICAGO 10 HEGEWISCH 10 SOUTH CHICAGO | Unverified Unverified Partially Verified Partially Verified Unverified | | |
| 26-05-105-034-0000 26-06-422-002-0000 26-03-106-010-0000 26-30-306-021-0000 26-30-306-021-0000 25-31-206-026-0000 25-31-32-06-026-0000 25-31-32-06-026-0000 25-31-32-06-026-0000 21-31-428-006-0000 21-31-428-006-0000 26-30-400-031-0000 26-30-400-031-0000 26-05-103-029-0000 26-103-029-0000 26-103-029-0000 26-05-105-036-0216-0000 26-05-105-036-0216-0000 26-05-105-036-0000 26-05-105-036-0000 26-05-106-00000 26-05-106-00000 26-05-106-00000 26-05-106-000000 26-05-106-0000000 26-05-106-0000000 26-05-106-0000000000000000000000000000000 | 8926 S MACKINAW AVE 2917 E 94TH ST 10716 S BUFFALO AVE 8927 S MACKINAW AVE 2942 E 127TH ST 8804 S MACKINAW AVE 10706 S TORRENCE AVE 3214 E 93RD ST 8826 S MACKINAW AVE 8615 S BALTIMORE AVE 8458 S BUFFALO AVE 8817 S HOUSTON AVE 3028 E 127TH ST 8925 S COMMERCIAL AVE 8820 S MACKINAW AVE 10825 S BURLEY AVE 10049 S EWING AVE 8928 S MACKINAW AVE 10112 S COMMERCIAL AVE 8810 S HOUSTON AVE 8928 S MACKINAW AVE 10112 S COMMERCIAL AVE 8810 S HOUSTON AVE 8928 S MACKINAW AVE 10112 S COMMERCIAL AVE 8810 S HOUSTON AVE 8925 S MACKINAW AVE 10112 S COMMERCIAL AVE 8810 S HOUSTON AVE 8755 S BURLEY AVE 8030 S BALTIMORE AVE 8925 S MACKINAW AVE 10825 S MACKINAW AVE 10825 S MACKINAW AVE 8925 S MACKINAW AVE 8925 S MACKINAW AVE 8925 S MACKINAW AVE 3010 E 127TH ST 10845 S BURLEY AVE 10829 S BURLEY AVE 8811 S BURLEY AVE 8811 S BURLEY AVE | Owned by City | RS-2 M1-2 RS-2 RS-2 RS-2 RS-2 C1-1 RS-2 RS-2 RS-3 RS-2 RS-2 M1-2 RS-2 RS-3 RS-2 RS-3 RS-2 RS-3 RS-2 RS-3 RS-3 RS-2 RS-3 RS-2 RS-3 RS-2 RS-3 RS-2 RS-3 RS-2 RS-3 RS-2 RS-3 RS-2 RS-3 RS-2 RS-3 RS-2 RS-3 RS-2 RS-3 RS-2 RS-3 RS-2 RS-3 RS-2 RS-3 RS-2 RS-3 RS-2 RS-3 RS-2 RS-3 RS-2 RS-3 RS-2 RS-3 RS-2 RS-3 RS-2 RS-3 RS-2 RS-3 RS-2 RS-3 RS-2 RS-3 RS-2 RS-3 RS-2 RS-3 RS-3 RS-2 RS-3 RS-3 RS-3 RS-3 RS-3 RS-3 RS-3 RS-3 | 10 SOUTH CHICAGO 10 CALUMET HEIGHTS 10 EAST SIDE 10 SOUTH CHICAGO | Unverified Partially Verified Partially Verified Partially Verified Unverified | | |
| 26-05-105-034-0000 26-06-422-002-0000 26-18-205-032-0000 26-05-106-010-0000 26-30-306-021-0000 25-13-206-025-0000 25-13-206-025-0000 25-13-206-026-0000 21-31-2428-006-0000 21-31-428-006-0000 21-31-428-006-0000 25-30-400-031-0000 26-06-211-007-0000 26-06-211-007-0000 26-06-210-038-0000 26-07-164-005-0000 26-07-164-005-0000 26-07-164-005-0000 26-07-164-005-0000 26-07-164-005-0000 26-07-164-005-0000 26-07-164-005-0000 26-07-164-005-0000 26-07-164-005-0000 26-07-164-005-0000 26-07-164-005-0000 26-07-164-005-0000 26-07-100-00000 26-07-100-00000 26-07-100-00000 26-07-100-00000 26-07-100-00000 26-07-100-00000 26-07-100-000000 26-07-100-000000 26-07-100-0000000000000000000000000000000 | 8926 S MACKINAW AVE 2917 E 94TH ST 10716 S BUFFALO AVE 8927 S MACKINAW AVE 2942 E 127TH ST 8804 S MACKINAW AVE 10706 S TORRENCE AVE 3214 E 93RD ST 8826 S MACKINAW AVE 8615 S BALTIMORE AVE 8816 S BALTIMORE AVE 8815 S BUFFALO AVE 8817 S HOUSTON AVE 8028 E 127TH ST 8952 S COMMERCIAL AVE 8820 S MACKINAW AVE 10825 S BURLEY AVE 10049 S EWING AVE 8928 S MACKINAW AVE 10112 S COMMERCIAL AVE 8426 S BALTIMORE AVE 8810 S HOUSTON AVE 8925 S MACKINAW AVE 10112 S COMMERCIAL AVE 8810 S HOUSTON AVE 8925 S MACKINAW AVE 10112 S COMMERCIAL AVE 8426 S BALTIMORE AVE 8810 S HOUSTON AVE 8735 S BURLEY AVE 8030 S BALTIMORE AVE 8925 S MACKINAW AVE 8021 S MACKINAW AVE 8022 S MACKINAW AVE 8031 B E 197TH ST 10845 S BURLEY AVE 8032 S BURLEY AVE 8033 S BURLEY AVE 8033 S BURLEY AVE | Owned by City | RS-2 M1-2 RS-2 RS-2 RS-2 RS-2 RS-2 C1-1 B2-2 RS-3 RS-2 RS-3 RS-2 RS-2 RS-2 RS-3 RS-3 RS-3 RS-3 RS-3 RS-3 RS-3 RS-2 RS-2 RS-2 RS-2 RS-2 RS-2 RS-2 RS-2 | 10 SOUTH CHICAGO 10 CALUMET HEIGHTS 10 EAST SIDE 10 SOUTH CHICAGO | Unverified Unverified Partially Verified Partially Verified Unverified Partially Verified Unverified Partially Verified Unverified | | |
| 26-05-105-034-0000 26-06-422-002-0000 26-18-205-032-0000 26-05-106-010-0000 26-30-306-021-0000 25-31-306-021-0000 25-13-206-026-0000 25-13-206-026-0000 25-13-206-026-0000 21-31-2205-045-0000 26-06-211-007-0000 26-30-400-031-0000 26-06-211-007-0000 26-08-117-001-0000 26-08-117-001-0000 26-08-117-001-0000 26-05-100-00000 21-31-412-004-0000 26-05-100-0000 21-31-412-001-0000 26-05-100-00000 21-31-412-001-0000 26-05-100-00000 21-31-412-001-0000 26-05-100-00000 21-31-412-001-00000 26-05-100-000000 26-05-100-000000 26-05-100-0000000 26-05-100-0000000000000000000000000000000 | 8926 S MACKINAW AVE 2917 E 94TH ST 10716 S BUFFALO AVE 8927 S MACKINAW AVE 2942 E 127TH ST 8804 S MACKINAW AVE 10706 S TORRENCE AVE 3214 E 93RD ST 8226 S MACKINAW AVE 8015 S BALTIMORE AVE 8458 S BUFFALO AVE 8520 S MACKINAW AVE 10825 S BURLEY AVE 10049 S EWING AVE 8928 S MACKINAW AVE 10112 S COMMERCIAL AVE 8426 S BALTIMORE AVE 8426 S BALTIMORE AVE 8430 S BUSTEY AVE 8630 S BALTIMORE AVE 8630 S BALTIMORE AVE 8630 S BURLEY AVE 8630 S BURLEY AVE 8630 S BURLEY AVE 8723 S BURLEY AVE | Owned by City | RS-2 M1-2 RS-2 RS-2 RS-2 RS-2 RS-2 RS-3 RS-3 RS-3 RS-2 B1-2 M1-2 M1-1 RS-2 RS-3 RS-2 RS-2 RS-3 RS-2 RS-2 RS-3 RT-4 RS-3 RS-2 RS-2 RS-2 RS-3 RT-4 RS-3 RS-2 RS-2 RS-2 RS-2 RS-2 RS-2 RS-3 RT-4 RS-3 RS-2 RS-2 RS-2 RS-3 RT-4 RS-3 RS-2 RS-2 RS-3 RT-4 RS-3 RS-2 RS-3 RT-4 RS-3 RS-2 RS-3 RT-4 RS-3 RS-2 RS-3 RS-2 RS-3 RS-3 RS-3 RS-3 RS-3 RS-2 RS-3 RS-2 RS-3 RS-2 RS-3 RS-2 RS-3 RS-2 RS-3 RS-3 RS-3 RS-2 RS-3 RS-2 RS-3 RS-3 RS-3 RS-3 RS-3 RS-3 RS-3 RS-3 | 10 SOUTH CHICAGO 10 CALUMET HEIGHTS 10 EAST SIDE 10 SOUTH CHICAGO 10 SOUTH DEERING 10 SOUTH CHICAGO | Unverified Unverified Partially Verified Partially Verified Unverified Partially Verified Unverified | | |
| 26-05-105-034-0000 26-06-422-002-0000 26-03-106-010-0000 26-03-306-021-0000 26-03-306-021-0000 25-03-20-0000 25-103-025-0000 25-13-206-026-0000 26-06-413-033-0000 26-06-413-033-0000 21-31-428-006-0000 21-31-428-006-0000 26-06-211-007-0000 26-06-210-0000 26-06-210-0000 26-05-103-029-0000 26-103-029-0000 26-05-105-035-0000 26-05-105-035-0000 26-05-106-0000 26-05-106-0000 26-05-106-0000 26-05-106-0000 26-05-106-0000 26-05-106-0000 26-05-106-00000 26-05-106-00000 26-05-106-00000 26-05-106-000000 26-05-106-000000 26-05-106-0000000 26-05-106-0000000 26-05-106-0000000000000000000000000000000 | 8926 S MACKINAW AVE 2917 E 94TH ST 10716 S BUFFALO AVE 8927 S MACKINAW AVE 2942 E 127TH ST 8804 S MACKINAW AVE 10706 S TORRENCE AVE 3214 E 93RD ST 8826 S MACKINAW AVE 8615 S BALTIMORE AVE 8458 S BUFFALO AVE 8817 S HOUSTON AVE 3028 E 127TH ST 8952 S COMMERCIAL AVE 8820 S MACKINAW AVE 10825 S BURLEY AVE 10049 S EWING AVE 8928 S MACKINAW AVE 10112 S COMMERCIAL AVE 8820 S MACKINAW AVE 10112 S COMMERCIAL AVE 8826 S BURLEY AVE 10049 S EWING AVE 8928 S MACKINAW AVE 10112 S COMMERCIAL AVE 8810 S HOUSTON AVE 8755 S BURLEY AVE 8630 S BALTIMORE AVE 8925 S MACKINAW AVE 1012 S HOUSTON AVE 8755 S BURLEY AVE 10829 S MACKINAW AVE 10829 S BURLEY AVE 10830 S BUFFALO AVE 3058 E 93RD ST 9610 S AVENUE M 10758 S TORRENCE AVE 10334 S HOXIE AVE | Owned by City | RS-2 M1-2 RS-2 RS-2 RS-2 RS-2 C1-1 B2-2 RS-3 RS-2 RS-3 RS-2 RS-2 M1-1 RS-2 RS-2 RS-3 RS-2 RS-2 RS-2 RS-2 RS-3 RS-2 RS-2 RS-2 RS-3 RS-2 RS-2 RS-3 RS-2 RS-2 RS-2 RS-3 RS-2 RS-2 RS-2 RS-3 RS-2 RS-2 RS-2 RS-2 RS-3 RS-2 RS-2 RS-3 RS-2 RS-2 RS-3 RS-2 RS-3 RS-2 RS-3 RS-2 RS-3 RS-2 RS-3 RS-2 RS-3 RS-2 RS-2 RS-3 RS-2 RS-3 RS-2 RS-3 RS-2 RS-3 RS-2 RS-2 RS-2 RS-3 RS-2 RS-2 RS-2 RS-2 RS-2 RS-2 RS-2 RS-2 | 10 SOUTH CHICAGO 10 CALUMET HEIGHTS 10 EAST SIDE 10 SOUTH CHICAGO | Unverified Unverified Partially Verified Partially Verified Unverified | | |
| 26-05-105-034-0000 26-06-422-002-0000 26-18-205-032-0000 26-35-106-010-0000 26-33-306-021-0000 25-33-206-025-0000 25-13-206-026-0000 25-13-206-026-0000 21-31-228-006-0000 21-31-428-006-0000 21-31-428-006-0000 25-31-408-0000 26-06-210-0000 26-06-210-0000 26-06-210-0000 26-06-210-0000 26-06-210-0000 26-06-210-0000 26-05-103-0000 26-05-103-0000 26-05-103-0000 26-05-103-0000 26-05-103-0000 26-05-103-0000 26-05-103-0000 26-05-103-0000 26-05-103-0000 26-05-103-00000 26-05-103-00000 26-05-103-00000 26-05-103-00000 26-05-103-00000 26-05-103-00000 26-05-103-00000 26-05-103-00000 26-05-103-00000 26-05-103-00000 26-05-103-00000 26-05-103-000000 26-05-103-00000000000000000000000000000000 | 8926 S MACKINAW AVE 2917 E 94TH ST 10716 S BUFFALO AVE 8927 S MACKINAW AVE 2942 E 127TH ST 8804 S MACKINAW AVE 10706 S TORRENCE AVE 3214 E 93RD ST 8826 S MACKINAW AVE 6115 S BALTIMORE AVE 8816 S BALTIMORE AVE 8817 S HOUSTON AVE 8028 E 127TH ST 8952 S COMMERCIAL AVE 8820 S MACKINAW AVE 10825 S BURLEY AVE 10049 S EWING AVE 8928 S MACKINAW AVE 10112 S COMMERCIAL AVE 8810 S HOUSTON AVE 8928 S MACKINAW AVE 10112 S COMMERCIAL AVE 8810 S HOUSTON AVE 8925 S MACKINAW AVE 10112 S COMMERCIAL AVE 8810 S HOUSTON AVE 8925 S MACKINAW AVE 10112 S COMMERCIAL AVE 8810 S HOUSTON AVE 8735 S BURLEY AVE 8030 S BALTIMORE AVE 8925 S MACKINAW AVE 80310 E 127TH ST 10845 S BURLEY AVE 8032 S BURLEY AVE 8033 S BURLEY AVE 8032 S BURLEY AVE 8032 S BURLEY AVE 8033 S BURLEY AVE 8031 S BURLEY AVE 8031 S BURLEY AVE 8032 S BURLEY AVE 8031 S BURLEY AVE 8032 S BURLEY AVE 8031 S BURLEY AVE 8032 S BURLEY AVE 8031 S BURLEY AVE 8032 S BURLEY AVE 8033 S BURLEY AVE | Owned by City | RS-2 M1-2 RS-2 RS-2 RS-2 RS-2 RS-2 C1-1 B2-2 RS-3 RS-3 RS-3 RS-2 M1-1 RS-2 RS-2 RS-3 RS-3 RS-3 RS-3 RS-3 RS-2 RS-2 RS-2 RS-2 RS-2 RS-2 RS-2 RS-2 | 10 SOUTH CHICAGO 10 CALUMET HEIGHTS 10 EAST SIDE 10 SOUTH CHICAGO 10 SOUTH DEERING 10 SOUTH DEERING 10 SOUTH DEERING | Unverified Unverified Partially Verified Partially Verified Unverified | | |
| 26-05-105-034-0000 26-06-422-002-0000 26-03-106-010-0000 26-03-306-021-0000 26-03-306-021-0000 25-03-20-0000 25-103-025-0000 25-13-206-026-0000 26-06-413-033-0000 26-06-413-033-0000 21-31-428-006-0000 21-31-428-006-0000 26-06-211-007-0000 26-06-210-0000 26-06-210-0000 26-05-103-029-0000 26-103-029-0000 26-05-105-035-0000 26-05-105-035-0000 26-05-106-0000 26-05-106-0000 26-05-106-0000 26-05-106-0000 26-05-106-0000 26-05-106-0000 26-05-106-00000 26-05-106-00000 26-05-106-00000 26-05-106-000000 26-05-106-000000 26-05-106-0000000 26-05-106-0000000 26-05-106-0000000000000000000000000000000 | 8926 S MACKINAW AVE 2917 E 94TH ST 10716 S BUFFALO AVE 8927 S MACKINAW AVE 2942 E 127TH ST 8804 S MACKINAW AVE 10706 S TORRENCE AVE 3214 E 93RD ST 8826 S MACKINAW AVE 8615 S BALTIMORE AVE 8458 S BUFFALO AVE 8817 S HOUSTON AVE 3028 E 127TH ST 8952 S COMMERCIAL AVE 8820 S MACKINAW AVE 10825 S BURLEY AVE 10049 S EWING AVE 8928 S MACKINAW AVE 10112 S COMMERCIAL AVE 8820 S MACKINAW AVE 10112 S COMMERCIAL AVE 8826 S BURLEY AVE 10049 S EWING AVE 8928 S MACKINAW AVE 10112 S COMMERCIAL AVE 8810 S HOUSTON AVE 8755 S BURLEY AVE 8630 S BALTIMORE AVE 8925 S MACKINAW AVE 1012 S HOUSTON AVE 8755 S BURLEY AVE 10829 S MACKINAW AVE 10829 S BURLEY AVE 10830 S BUFFALO AVE 3058 E 93RD ST 9610 S AVENUE M 10758 S TORRENCE AVE 10334 S HOXIE AVE | Owned by City | RS-2 M1-2 RS-2 RS-2 RS-2 RS-2 C1-1 B2-2 RS-3 RS-2 RS-3 RS-2 RS-2 M1-1 RS-2 RS-2 RS-3 RS-2 RS-2 RS-2 RS-2 RS-3 RS-2 RS-2 RS-2 RS-3 RS-2 RS-2 RS-3 RS-2 RS-2 RS-2 RS-3 RS-2 RS-2 RS-2 RS-3 RS-2 RS-2 RS-2 RS-2 RS-3 RS-2 RS-2 RS-3 RS-2 RS-2 RS-3 RS-2 RS-3 RS-2 RS-3 RS-2 RS-3 RS-2 RS-3 RS-2 RS-3 RS-2 RS-2 RS-3 RS-2 RS-3 RS-2 RS-3 RS-2 RS-3 RS-2 RS-2 RS-2 RS-3 RS-2 RS-2 RS-2 RS-2 RS-2 RS-2 RS-2 RS-2 | 10 SOUTH CHICAGO 10 CALUMET HEIGHTS 10 EAST SIDE 10 SOUTH CHICAGO | Unverified Unverified Partially Verified Partially Verified Unverified | | |
| 26-05-105-034-0000 26-06-422-002-0000 26-106-012-0000 26-30-306-021-0000 26-30-306-021-0000 25-31-306-021-0000 25-13-206-026-0000 25-13-206-026-0000 25-13-206-032-0000 21-31-428-006-0000 21-31-428-006-0000 26-30-400-031-0000 26-06-211-007-0000 26-08-117-001-0000 26-08-117-001-0000 26-08-117-001-0000 26-05-105-035-0000 26-05-105-035-0000 26-05-106-029-0000 21-31-412-004-0000 26-05-100-006-0000 26-05-100-006-0000 26-05-100-006-0000 26-05-100-006-0000 26-05-100-006-0000 26-05-100-006-0000 26-05-100-006-0000 26-05-100-006-0000 26-05-100-006-0000 26-05-100-006-0000 26-05-100-006-0000 26-05-100-006-0000 26-05-100-006-0000 26-05-100-006-0000 26-05-100-006-0000 26-05-100-006-0000 26-05-100-006-0000 26-05-100-006-0000 26-05-101-006-0000 26-05-101-006-0000 26-05-101-006-0000 25-05-102-005-0000 25-05-102-005-0000 25-05-102-005-0000 25-05-13-302-07-30000 21-31-221-044-0000 25-05-131-026-047-0000 25-131-026-047-0000 25-131-026-047-0000 25-131-023-017-0000 25-131-023-017-0000 25-101-016-0000 25-101-016-0000 | 8926 S MACKINAW AVE 2917 E 94TH ST 10716 S BUFFALO AVE 8927 S MACKINAW AVE 2942 E 127TH ST 8804 S MACKINAW AVE 10706 S TORRENCE AVE 3214 E 93RD ST 8226 S MACKINAW AVE 10706 S TORRENCE AVE 3214 E 93RD ST 8226 S MACKINAW AVE 8615 S BALTIMORE AVE 8458 S BUFFALO AVE 8458 S BUFFALO AVE 8458 S BUFFALO AVE 8458 S BUFFALO AVE 8520 S MACKINAW AVE 10325 S LURLEY AVE 10049 S EWING AVE 8928 S MACKINAW AVE 10112 S COMMERCIAL AVE 8426 S BALTIMORE AVE 8426 S BALTIMORE AVE 8430 S HOUSTON AVE 8530 S BURLEY AVE 8630 S BALTIMORE AVE 8525 S MACKINAW AVE 10125 S MACKINAW AVE 10125 S MACKINAW AVE 8630 S BULTEY AVE 8630 S BULTEY AVE 8630 S BULTEY AVE 8630 S BURLEY AVE 8631 S BURLEY AVE 8632 S BURLEY AVE 8723 S BURLEY AVE 8723 S BURLEY AVE 10824 S BURLEY AVE 10825 S BURLEY AVE 10825 S BURLEY AVE 10826 S BURLEY AVE 10826 S BURLEY AVE 10827 S BURLEY AVE 10828 S BURLEY AVE 10828 S BURLEY AVE 10830 S BURLEY AVE 10830 S BURLEY AVE 10830 S BURLEY AVE 10831 S BURLEY AVE 10845 S BURLEY AVE 10845 S BURLEY AVE 10845 S BURLEY AVE 10846 S AND ST 10847 S BURLEY AVE 10847 S BURLEY AVE 10848 S BURLE | Owned by City | RS-2 M1-2 RS-2 RS-2 RS-2 RS-2 RS-2 RS-3 RS-3 RS-3 RS-2 B1-2 M1-2 M1-1 RS-2 RS-2 RS-3 RS-2 RS-2 RS-3 RT-4 RS-3 RS-2 RS-2 RS-2 RS-2 RS-2 RS-2 RS-2 RS-2 | 10 SOUTH CHICAGO 10 CALUMET HEIGHTS 10 EAST SIDE 10 SOUTH CHICAGO 10 SOUTH DEERING 10 SOUTH CHICAGO 10 SOUTH | Unverified Unverified Partially Verified Partially Verified Unverified | | |
| 26-05-105-034-0000 26-06-422-002-0000 26-08-205-032-0000 26-05-106-010-0000 26-30-306-021-0000 25-05-103-025-0000 25-13-206-026-0000 26-06-413-033-0000 26-06-413-033-0000 21-31-428-006-0000 21-31-428-006-0000 26-06-211-007-0000 26-06-211-007-0000 26-06-210-008-0000 26-05-103-029-0000 26-108-101-00000 26-05-105-003-0000 26-05-105-003-0000 26-05-106-009-0000 26-05-106-009-0000 26-05-106-009-0000 26-05-106-009-0000 26-05-106-009-0000 26-05-106-009-0000 26-05-106-009-0000 26-05-106-009-0000 26-05-106-009-0000 26-05-106-009-0000 26-05-103-030-0000 26-05-103-030-0000 26-05-103-030-0000 26-05-103-030-0000 26-05-103-030-0000 26-05-103-030-0000 26-05-103-030-0000 26-05-103-030-0000 26-05-103-030-0000 26-05-103-030-0000 26-05-103-030-0000 26-05-133-026-0000 25-33-32-03-0000 21-32-201-040-0000 25-05-313-026-0000 25-13-206-047-0000 21-31-208-047-0000 21-31-208-017-00000 25-13-12-03-017-00000 25-13-12-03-017-00000 25-13-12-03-017-00000 25-13-12-03-017-00000 25-13-12-03-017-00000 25-13-12-03-017-00000 25-13-12-03-017-00000 25-13-12-03-017-00000 25-13-12-03-017-00000 25-13-12-03-017-00000 25-13-12-03-017-00000 25-13-12-03-017-00000 25-13-12-03-017-00000 25-13-12-03-017-00000 25-13-12-03-017-00000 25-13-12-03-017-00000 25-13-12-03-017-00000 25-13-12-03-017-00000 25-13-12-03-017-00000 25-13-12-03-017-00000 25-13-12-03-017-00000 25-13-12-03-017-00000 25-13-12-03-017-00000 25-13-12-03-017-00000 25-13-12-03-017-00000 25-13-12-03-017-00000 25-13-12-03-017-00000 25-13-12-03-017-00000 25-13-12-03-017-00000 25-13-12-03-017-00000 25-13-12-03-017-00000 25-13-12-03-017-00000 25-13-12-03-017-00000 25-13-12-03-017-00000 25-13-12-03-017-00000 25-13-12-03-017-00000 | 8926 S MACKINAW AVE 2917 E 94TH ST 10716 S BUFFALO AVE 8927 S MACKINAW AVE 2942 E 127TH ST 8804 S MACKINAW AVE 10706 S TORRENCE AVE 3214 E 93RD ST 8826 S MACKINAW AVE 8615 S BALTIMORE AVE 8815 S BALTIMORE AVE 8817 S HOUSTON AVE 8015 S BALTIMORE AVE 8818 S BUFFALO AVE 8810 S MACKINAW AVE 10825 S BURLEY AVE 10049 S EWINIO AVE 8928 S MACKINAW AVE 10112 S COMMERCIAL AVE 8810 S HOUSTON AVE 8825 S MACKINAW AVE 10112 S COMMERCIAL AVE 8816 S BALTIMORE AVE 8817 S BURLEY AVE 8810 S BALTIMORE AVE 8825 S MACKINAW AVE 1012 S BURLEY AVE 10829 S BURLEY AVE 10830 S BUFFALO AVE 10830 S BUFFALO AVE 10836 S SOR BOS ST 9610 S AVENUE M 10758 S TORRENCE AVE 10338 S TORRENCE AVE 10338 S COMMERCIAL AVE 10033 S COMMERCIAL AVE 10033 S COMMERCIAL AVE 10035 S S OMMERCIAL AVE 10035 S COMMERCIAL AVE 10035 S COMMERCIAL AVE 10348 S AVENUE L | Owned by City | RS-2 M1-2 RS-2 RS-2 RS-2 RS-2 C1-1 B2-2 RS-3 RS-3 RS-2 RS-2 M1-2 RS-2 RS-3 RS-3 RS-3 RS-3 RS-3 RS-3 RS-3 RS-2 RS-2 RS-2 RS-2 RS-3 RS-2 RS-2 RS-2 RS-3 RS-2 RS-3 RS-2 RS-3 RS-2 RS-3 RS-2 RS-3 RS-3 RS-3 RS-3 RS-3 RS-3 RS-3 RS-3 | 10 SOUTH CHICAGO 10 CALUMET HEIGHTS 10 EAST SIDE 10 SOUTH CHICAGO 10 SOUTH | Unverified Unverified Partially Verified Partially Verified Unverified | | |
| 26-05-105-034-0000 26-06-422-002-0000 26-08-205-032-0000 26-05-106-010-0000 26-30-306-021-0000 25-30-306-021-0000 25-31-206-026-0000 25-31-206-026-0000 25-31-206-026-0000 21-31-428-006-0000 21-31-428-006-0000 26-05-103-029-0000 26-05-103-029-0000 26-05-103-029-0000 26-05-103-029-0000 26-05-105-035-0000 26-05-105-035-0000 26-05-105-035-0000 26-05-106-020-0000 26-05-106-020-0000 26-05-106-020-0000 26-05-106-020-0000 26-05-106-0000 26-05-106-00000 26-05-106-00000 26-05-106-00000 26-05-106-00000 26-05-106-00000 26-05-106-000000 26-05-103-030-0000 26-05-103-030-0000 26-05-103-030-0000 26-05-103-030-0000 26-05-103-030-0000 26-05-103-030-0000 26-05-103-030-0000 26-05-103-030-0000 26-05-130-030-0000 26-05-130-030-0000 26-05-130-030-0000 26-05-130-030-0000 26-05-130-030-0000 26-05-130-00000 26-05-130-000000 26-05-102-005-00000 25-13-248-016-0000 25-13-248-016-0000 25-13-12-007-00000 26-05-105-000000 26-05-105-000000 26-05-105-000000 26-05-105-0000000 26-05-105-0000000000000000000000000000000 | 8926 S MACKINAW AVE 2917 E 94TH ST 10716 S BUFFALO AVE 8927 S MACKINAW AVE 2942 E 127TH ST 8804 S MACKINAW AVE 10706 S TORRENCE AVE 3214 E 93RD ST 8826 S MACKINAW AVE 6115 S BALTIMORE AVE 8816 S BALTIMORE AVE 8817 S HOUSTON AVE 8028 E 127TH ST 8952 S COMMERCIAL AVE 8820 S MACKINAW AVE 10825 S BURLEY AVE 10049 S EWING AVE 8928 S MACKINAW AVE 10112 S COMMERCIAL AVE 8821 S HOUSTON AVE 8928 S MACKINAW AVE 10112 S COMMERCIAL AVE 8810 S HOUSTON AVE 8925 S MACKINAW AVE 10112 S COMMERCIAL AVE 8810 S HOUSTON AVE 8925 S MACKINAW AVE 10112 S COMMERCIAL AVE 8810 S HOUSTON AVE 8735 S BURLEY AVE 8030 S BALTIMORE AVE 8925 S MACKINAW AVE 80310 E 127TH ST 10845 S BURLEY AVE 10829 S BURLEY AVE 10830 S BURLEY AVE 10930 S AVENUE M 10758 S TORRENCE AVE 10931 S COMMERCIAL AVE 10931 S DURLEY AVE 10931 S DURLEY AVE 10931 S DURLEY AVE | Owned by City | RS-2 M1-2 RS-2 RS-2 RS-2 RS-2 RS-2 C1-1 RS-2 RS-3 RS-3 RS-2 RS-2 RS-2 RS-3 RS-3 RS-3 RS-3 RS-3 RS-3 RS-2 RS-2 RS-2 RS-2 RS-2 RS-3 RS-2 RS-2 RS-2 RS-3 RS-2 RS-3 RS-2 RS-2 RS-2 RS-3 RS-3 RS-2 RS-3 RS-3 RS-3 RS-2 RS-2 RS-3 RS-3 RS-3 RS-3 RS-3 RS-3 RS-3 RS-3 | 10 SOUTH CHICAGO 10 CALUMET HEIGHTS 10 EAST SIDE 10 SOUTH CHICAGO | Unverified Unverified Partially Verified Partially Verified Unverified | | |
| 26-05-105-034-0000 26-06-422-002-0000 26-18-205-032-0000 26-30-106-010-0000 26-30-306-021-0000 25-31-206-025-0000 25-31-206-025-0000 25-31-206-026-0000 21-31-428-006-0000 21-31-428-006-0000 26-30-400-031-0000 26-30-400-031-0000 26-30-400-031-0000 26-30-30-0000 26-30-30-0000 26-30-30-0000 26-30-30-0000 26-30-30-0000 26-30-30-0000 26-30-30-0000 26-30-30-0000 26-30-30-0000 26-30-30-30-0000 26-30-30-30-30-0000 26-30-30-30-30-30-30-30-30-30-30-30-30-30- | 8926 S MACKINAW AVE 2917 E 94TH ST 10716 S BUFFALO AVE 8927 S MACKINAW AVE 2942 E 127TH ST 8804 S MACKINAW AVE 10706 S TORRENCE AVE 3214 E 93RD ST 8826 S MACKINAW AVE 6115 S BALTIMORE AVE 8816 S BALTIMORE AVE 8817 S HOUSTON AVE 8028 E 127TH ST 8952 S COMMERCIAL AVE 8820 S MACKINAW AVE 10825 S BURLEY AVE 10049 S EWING AVE 8928 S MACKINAW AVE 10112 S COMMERCIAL AVE 8821 S HOUSTON AVE 8928 S MACKINAW AVE 10112 S COMMERCIAL AVE 8810 S HOUSTON AVE 8925 S MACKINAW AVE 10112 S COMMERCIAL AVE 8826 S BALTIMORE AVE 8810 S HOUSTON AVE 8755 S BURLEY AVE 8030 S BALTIMORE AVE 8822 S MACKINAW AVE 8031 S BALTIMORE AVE 8032 S BURLEY AVE 10829 S BURLEY AVE 10829 S BURLEY AVE 10829 S BURLEY AVE 10830 S BURLEY AVE 8031 S BAURLEY AVE 10540 S MARQUETTE AVE 80350 S BUFFALO AVE 8039 S BURLEY AVE 8039 S BALTIMORE AVE 10534 S HOXLE AVE 8039 S BURLEY AVE 8039 S BURLEY AVE 8039 S BURLEY AVE 8039 S BURLEY AVE | Owned by City | RS-2 M1-2 RS-2 RS-2 RS-2 RS-2 RS-2 RS-3 RS-2 RS-3 RS-3 RS-2 M1-2 RS-2 RS-3 RS-3 RS-3 RS-3 RS-3 RS-2 RS-2 RS-2 RS-2 RS-2 RS-2 RS-2 RS-2 | 10 SOUTH CHICAGO 10 CALUMET HEIGHTS 10 EAST SIDE 10 SOUTH CHICAGO 10 SOUTH DEERING 10 SOUTH CHICAGO 10 SOUTH CHICAGO 10 SOUTH CHICAGO 10 HEGEWISCH 10 SOUTH CHICAGO | Unverified Unverified Partially Verified Partially Verified Unverified | | |
| 26-05-105-034-0000 26-06-422-002-0000 26-03-106-010-0000 26-30-306-021-0000 26-30-306-021-0000 25-13-206-025-0000 25-13-206-025-0000 25-13-206-025-0000 25-13-206-025-0000 21-31-428-005-0000 21-31-428-005-0000 26-30-400-031-0000 26-30-400-031-0000 26-30-400-031-0000 26-31-0000 26-31-0000 26-31-0000 26-31-0000 26-31-0000 26-31-0000 26-31-0000 26-31-0000 26-31-0000 26-31-0000 26-31-0000 26-31-0000 26-31-0000 26-31-0000 26-31-0000 26-31-0000 26-31-0000 26-31-0000 26-31-0000 26-31-0000 26-31-0000 26-31-0000 26-31-0000 26-31-0000 26-31-00000 26-31-00000 26-31-00000 26-31-00000 26-31-000000 26-31-00000000000000000000000000000000000 | 8926 S MACKINAW AVE 2917 E 94TH ST 10716 S BUFFALO AVE 8927 S MACKINAW AVE 2942 E 127TH ST 8804 S MACKINAW AVE 10706 S TORRENCE AVE 3214 E 93RD ST 8826 S MACKINAW AVE 8615 S BALTIMORE AVE 8817 S HOUSTON AVE 8817 S HOUSTON AVE 8817 S HOUSTON AVE 8820 S MACKINAW AVE 10825 S BURLEY AVE 10049 S EWING AVE 8820 S MACKINAW AVE 10112 S COMMERCIAL AVE 8826 S MACKINAW AVE 10112 S COMMERCIAL AVE 8810 S HOUSTON AVE 8810 S HOUSTON AVE 8810 S HOUSTON AVE 8825 S MACKINAW AVE 10112 S COMMERCIAL AVE 8810 S HOUSTON AVE 8825 S MACKINAW AVE 10112 S COMMERCIAL AVE 8810 S HOUSTON AVE 8825 S MACKINAW AVE 10112 S COMMERCIAL AVE 8810 S BURLEY AVE 8821 S BURLEY AVE 8925 S MACKINAW AVE 10829 S BURLEY AVE 1028 E 127TH ST 10845 S BURLEY AVE 10829 S BURLEY AVE 10830 S BUFFALO AVE 8311 S BURLEY AVE 10536 S SORBORD ST 9610 S AVENUE M 10758 S TORRENCE AVE 8395 B SATIMORE AVE 10345 S HOMER AVE 10345 S HOMER AVE 10345 S AVENUE M 10758 S TORRENCE AVE 8940 S MACKINAW AVE 10345 S AVENUE L 10033 S COMMERCIAL AVE 10345 S AVENUE L 10700 S BURLEY AVE | Owned by City | RS-2 M1-2 RS-2 RS-2 RS-2 RS-2 C1-1 RS-2 RS-3 RS-2 RS-3 RS-2 RS-2 RS-2 RS-2 RS-3 RS-3 RS-3 RS-3 RS-3 RS-3 RS-2 RS-2 RS-2 RS-2 RS-2 RS-2 RS-2 RS-2 | 10 SOUTH CHICAGO 10 CALUMET HEIGHTS 10 EAST SIDE 10 SOUTH CHICAGO | Unverified Unverified Partially Verified Partially Verified Unverified | | |
| 26-05-105-034-0000 26-06-422-002-0000 26-08-20-0000 26-05-106-010-0000 26-03-306-021-0000 26-05-106-010-0000 25-13-206-026-0000 25-13-206-026-0000 26-06-413-033-0000 21-31-428-006-0000 21-31-428-006-0000 26-05-103-029-0000 26-05-103-029-0000 26-05-103-029-0000 26-05-103-029-0000 26-05-103-029-0000 26-05-103-029-0000 26-05-105-035-0000 26-05-105-035-0000 26-05-100-0000 26-05-100-00000 26-05-100-00000 26-05-100-00000 26-05-100-00000 26-05-100-0000000 26-05-100-0000000000000000000000000000000 | 8926 S MACKINAW AVE 2917 E 94TH ST 10716 S BUFFALO AVE 8927 S MACKINAW AVE 2942 E 127TH ST 8804 S MACKINAW AVE 10706 S TORRENCE AVE 3214 E 93RD ST 8826 S MACKINAW AVE 8215 S BALTIMORE AVE 8458 S BUFFALO AVE 8817 S HOUSTON AVE 3028 E 127TH ST 8952 S COMMERCIAL AVE 8820 S MACKINAW AVE 10825 S BURLEY AVE 10049 S EWING AVE 8928 S MACKINAW AVE 10112 S COMMERCIAL AVE 8810 S HOUSTON AVE 8928 S MACKINAW AVE 10112 S COMMERCIAL AVE 8810 S HOUSTON AVE 8755 S BURLEY AVE 8030 S BALTIMORE AVE 8810 S HOUSTON AVE 8725 S BURLEY AVE 10845 S BURLEY AVE 8030 S BALTIMORE AVE 8725 S MACKINAW AVE 8725 S BURLEY AVE 8723 S BURLEY AVE | Owned by City Ow | RS-2 M1-2 RS-2 RS-2 RS-2 RS-2 RS-2 RS-2 RS-2 RS | 10 SOUTH CHICAGO 10 CALUMET HEIGHTS 10 EAST SIDE 10 SOUTH CHICAGO 10 SOUTH DEERING 10 FAST SIDE 10 SOUTH CHICAGO 10 FAST SIDE 10 SOUTH CHICAGO | Unverified Unverified Partially Verified Partially Verified Unverified | | |
| 26-05-105-034-0000 26-06-422-002-0000 26-03-106-010-0000 26-30-306-021-0000 26-30-306-021-0000 25-13-206-025-0000 25-13-206-025-0000 25-13-206-025-0000 25-13-206-025-0000 21-31-428-005-0000 21-31-428-005-0000 26-30-400-031-0000 26-30-400-031-0000 26-30-400-031-0000 26-31-0000 26-31-0000 26-31-0000 26-31-0000 26-31-0000 26-31-0000 26-31-0000 26-31-0000 26-31-0000 26-31-0000 26-31-0000 26-31-0000 26-31-0000 26-31-0000 26-31-0000 26-31-0000 26-31-0000 26-31-0000 26-31-0000 26-31-0000 26-31-0000 26-31-0000 26-31-0000 26-31-0000 26-31-00000 26-31-00000 26-31-00000 26-31-00000 26-31-000000 26-31-00000000000000000000000000000000000 | 8926 S MACKINAW AVE 2917 E 94TH ST 10716 S BUFFALO AVE 8927 S MACKINAW AVE 2942 E 127TH ST 8804 S MACKINAW AVE 10706 S TORRENCE AVE 3214 E 93RD ST 8826 S MACKINAW AVE 8615 S BALTIMORE AVE 8817 S HOUSTON AVE 8817 S HOUSTON AVE 8817 S HOUSTON AVE 8820 S MACKINAW AVE 10825 S BURLEY AVE 10049 S EWING AVE 8820 S MACKINAW AVE 10112 S COMMERCIAL AVE 8826 S MACKINAW AVE 10112 S COMMERCIAL AVE 8810 S HOUSTON AVE 8810 S HOUSTON AVE 8810 S HOUSTON AVE 8825 S MACKINAW AVE 10112 S COMMERCIAL AVE 8810 S HOUSTON AVE 8825 S MACKINAW AVE 10112 S COMMERCIAL AVE 8810 S HOUSTON AVE 8825 S MACKINAW AVE 10112 S COMMERCIAL AVE 8810 S BURLEY AVE 8821 S BURLEY AVE 8925 S MACKINAW AVE 10829 S BURLEY AVE 1028 E 127TH ST 10845 S BURLEY AVE 10829 S BURLEY AVE 10830 S BUFFALO AVE 8311 S BURLEY AVE 10536 S SORBORD ST 9610 S AVENUE M 10758 S TORRENCE AVE 8395 B SATIMORE AVE 10345 S HOMER AVE 10345 S HOMER AVE 10345 S AVENUE M 10758 S TORRENCE AVE 8940 S MACKINAW AVE 10345 S AVENUE L 10033 S COMMERCIAL AVE 10345 S AVENUE L 10700 S BURLEY AVE | Owned by City | RS-2 M1-2 RS-2 RS-2 RS-2 RS-2 C1-1 RS-2 RS-3 RS-2 RS-3 RS-2 RS-2 RS-2 RS-2 RS-3 RS-3 RS-3 RS-3 RS-3 RS-3 RS-2 RS-2 RS-2 RS-2 RS-2 RS-2 RS-2 RS-2 | 10 SOUTH CHICAGO 10 CALUMET HEIGHTS 10 EAST SIDE 10 SOUTH CHICAGO | Unverified Unverified Partially Verified Partially Verified Unverified | | |

| 21-32-209-013-0000 | 8535 S BURLEY AVE | Owned by City - | RT-4 | 10 SOUTH CHICAGO | Partially Verified | - |
|--------------------------------------------------------------------------------------------------------------------------------------------------------------------------------------------------------------------------------------|-----------------------------------------------------------------------------------------------------------------------------------------------------------------------------------------------------------------------------|-------------------------------------------------------------------------------------------------------------------------------------------------------------------------------------------------------------------------------------------------|---------------------------------------------------------------------------------|---------------------------------------------------------------------------------------------------------------------------------------------------------|--------------------------------------------------------------------------------------------------------------------------------------------------------|---------------------------------------|
| 26-30-301-060-0000 | 12625 S SAGINAW AVE | Owned by City - | RS-2 | 10 HEGEWISCH | Unverified | - |
| 21-32-205-020-0000 | 8453 S BURLEY AVE | Owned by City - | RT-4 | 10 SOUTH CHICAGO | Partially Verified | |
| 26-05-103-028-0000 | 8812 S MACKINAW AVE | Owned by City - | RS-2 | 10 SOUTH CHICAGO | Unverified | _ |
| 26-31-401-048-0000 | 13504 S BRAINARD AVE | Owned by City - | PMD 6 | 10 HEGEWISCH | Unverified | _ |
| 26-05-103-031-0000 | 8824 S MACKINAW AVE | Owned by City - | RS-2 | 10 SOUTH CHICAGO | Unverified | _ |
| 26-05-105-036-0000 | 8930 S MACKINAW AVE | Owned by City - | RS-2 | 10 SOUTH CHICAGO | Unverified | _ |
| 26-06-204-003-0000 | 8707 S HOUSTON AVE | Owned by City - | RS-3 | 10 SOUTH CHICAGO | Unverified | _ |
| 26-19-206-023-0000 | 11702 S BUFFALO AVE | Owned by City - | PMD 6 | 10 HEGEWISCH | Unverified | |
| | | | | | | |
| 26-18-211-020-0000 | 10849 S BURLEY AVE | Owned by City - | M1-2 | 10 EAST SIDE | Unverified | - |
| 26-30-306-012-0000 | 12645 S EXCHANGE AVE | Owned by City - | RS-2 | 10 SOUTH DEERING | Unverified | - |
| 25-13-206-046-0000 | 10754 S TORRENCE AVE | Owned by City - | C1-1 | 10 SOUTH DEERING | Unverified | - |
| 21-31-428-007-0000 | 8619 S BALTIMORE AVE | Owned by City - | RS-3 | 10 SOUTH CHICAGO | Unverified | - |
| 25-13-206-025-0000 | 10702 S TORRENCE AVE | Owned by City - | C1-1 | 10 SOUTH DEERING | Unverified | - |
| 26-18-211-023-0000 | 10857 S BURLEY AVE | Owned by City - | M1-2 | 10 EAST SIDE | Unverified | - |
| 26-05-310-024-0000 | 3600 E 96TH ST | Owned by City - | C1-2 | 10 EAST SIDE | Unverified | |
| 26-05-102-051-0000 | 3246 E 89TH ST | Owned by City - | RT-4 | 10 SOUTH CHICAGO | Partially Verified | _ |
| 26-07-164-006-0000 | 10110 S COMMERCIAL AVE | Owned by City - | RS-2 | 10 SOUTH DEERING | Unverified | _ |
| 26-06-419-029-0000 | 9329 S BALTIMORE AVE | Owned by City - | M2-2 | 10 SOUTH CHICAGO | Partially Verified | _ |
| 26-31-420-008-0000 | 13610 S AVENUE O | Owned by City - | M1-1 | 10 HEGEWISCH | Unverified | _ |
| 21-32-205-041-0000 | 8448 S BUFFALO AVE | Owned by City - | RT-4 | 10 SOUTH CHICAGO | Partially Verified | |
| 26-31-410-018-0000 | 13543 S BRANDON AVE | | B3-1 | 10 HEGEWISCH | Partially Verified | |
| | | Owned by City - | | | | |
| 26-18-206-011-0000 | 10727 S BUFFALO AVE | Owned by City - | RS-2 | 10 EAST SIDE | Unverified | - |
| 21-32-206-008-0000 | 8427 S BUFFALO AVE | Owned by City - | RT-4 | 10 SOUTH CHICAGO | Partially Verified | - |
| 26-18-211-006-0000 | 10811 S BURLEY AVE | Owned by City - | M1-2 | 10 EAST SIDE | Unverified | - |
| 21-32-205-019-0000 | 8449 S BURLEY AVE | Owned by City - | RT-4 | 10 SOUTH CHICAGO | Unverified | - |
| 26-08-107-033-0000 | 9948 S AVENUE M | Owned by City - | M1-1 | 10 EAST SIDE | Unverified | - |
| 26-06-413-034-0000 | 3216 E 93RD ST | Owned by City - | B2-2 | 10 SOUTH CHICAGO | Partially Verified | - |
| 26-06-413-037-0000 | 3222 E 93RD ST | Owned by City - | B2-2 | 10 SOUTH CHICAGO | Partially Verified | |
| 26-06-225-023-0000 | 9034 S BALTIMORE AVE | Owned by City - | RT-4 | 10 SOUTH CHICAGO | Unverified | - |
| 21-31-410-043-0000 | 8458 S ESCANABA AVE | Owned by City - | RS-3 | 10 SOUTH CHICAGO | Unverified | _ |
| 21-32-208-026-0000 | 8546 S BURLEY AVE | Owned by City - | RT-4 | 10 SOUTH CHICAGO | Unverified | _ |
| 21-32-200-036-0000 | 8336 S BURLEY AVE | Owned by City - | RT-4 | 10 SOUTH CHICAGO | Unverified | _ |
| | | Owned by City - | M1-2 | | Unverified | |
| 26-18-211-008-0000 | 10819 S BURLEY AVE | | RS-2 | 10 EAST SIDE | Unverified | |
| 26-05-109-024-0000 | 9020 S MACKINAW AVE | Owned by City - | | 10 SOUTH CHICAGO | | - |
| 21-32-208-012-0000 | 8512 S BURLEY AVE | Owned by City - | RT-4 | 10 SOUTH CHICAGO | Unverified | - |
| 26-05-100-038-0000 | 8740 S BUFFALO AVE | Owned by City - | RS-2 | 10 SOUTH CHICAGO | Unverified | - |
| 26-30-302-024-0000 | 12610 S MANISTEE AVE | Owned by City - | RS-2 | 10 HEGEWISCH | Unverified | - |
| 21-32-200-034-0000 | 8332 S BURLEY AVE | Owned by City - | RT-4 | 10 SOUTH CHICAGO | Partially Verified | - |
| 26-18-211-004-0000 | 10807 S BURLEY AVE | Owned by City - | M1-2 | 10 EAST SIDE | Unverified | - |
| 26-06-210-011-0000 | 8829 S COMMERCIAL AVE | Owned by City - | B1-2 | 10 SOUTH CHICAGO | Unverified | |
| 26-18-211-017-0000 | 10843 S BURLEY AVE | Owned by City - | M1-2 | 10 EAST SIDE | Unverified | _ |
| 26-05-100-013-0000 | 8737 S BURLEY AVE | Owned by City - | RT-4 | 10 SOUTH CHICAGO | Unverified | _ |
| 26-05-102-004-0000 | 8809 S BURLEY AVE | Owned by City - | RT-4 | 10 SOUTH CHICAGO | Unverified | _ |
| 26-18-211-003-0000 | 10805 S BURLEY AVE | Owned by City - | M1-2 | 10 EAST SIDE | Unverified | |
| 26-05-103-026-0000 | 8806 S MACKINAW AVE | Owned by City - | RS-2 | 10 SOUTH CHICAGO | Unverified | |
| | | | | | | |
| 26-18-211-021-0000 | 10851 S BURLEY AVE | Owned by City - | M1-2 | 10 EAST SIDE | Unverified | - |
| 26-19-206-025-0000 | 11708 S BUFFALO AVE | Owned by City - | PMD 6 | 10 HEGEWISCH | Unverified | - |
| 26-05-102-009-0000 | 8821 S BURLEY AVE | Owned by City - | RT-4 | 10 SOUTH CHICAGO | Partially Verified | - |
| 26-06-204-005-0000 | 8713 S HOUSTON AVE | Owned by City - | RS-3 | 10 SOUTH CHICAGO | Unverified | - |
| 26-18-211-010-0000 | 10823 S BURLEY AVE | Owned by City - | M1-2 | 10 EAST SIDE | Unverified | - |
| 26-05-102-048-0000 | 3236 E 89TH ST | Owned by City - | RT-4 | 10 SOUTH CHICAGO | Partially Verified | - |
| 21-31-423-039-0000 | 2846 E 87TH ST | Owned by City - | B3-2 | 10 SOUTH CHICAGO | Unverified | |
| 26-05-100-042-0000 | 8750 S BUFFALO AVE | Owned by City - | RS-2 | 10 SOUTH CHICAGO | Unverified | _ |
| 26-05-102-006-0000 | 8815 S BURLEY AVE | Owned by City - | RT-4 | 10 SOUTH CHICAGO | Unverified | _ |
| 26-05-108-036-0000 | 3240 E 91ST ST | Owned by City - | RS-2 | 10 SOUTH CHICAGO | Unverified | _ |
| 26-30-305-018-0000 | 12620 S EXCHANGE AVE | Owned by City - | RS-2 | 10 SOUTH DEERING | Unverified | |
| | 8508 S BUFFALO AVE | | | | | - |
| 21-32-209-027-0000 26-05-105-039-0000 | | Owned by City - | RT-4 | 10 SOUTH CHICAGO | Unverified | - |
| | 8938 S MACKINAW AVE | Owned by City - | RS-2 | 10 SOUTH CHICAGO | Unverified | |
| 20-09-106-004-0000 | 4807 S UNION AVE | Owned by City - | RS-3 | 11 NEW CITY | Verified | 2/28/1978 - |
| 17-29-407-006-0000 | 2538 S ARCHER AVE | Owned by City - | PMD 11 | 11 BRIDGEPORT | Unverified | - |
| 17-28-328-043-0000 | 3048 S LOWE AVE | Owned by City - | POS-2 | 11 BRIDGEPORT | Unverified | - |
| 20-05-101-028-0000 | 1439 W PERSHING RD | Owned by City - | PMD 8 | 11 NEW CITY | Unverified | - |
| 17-33-118-006-0000 | 3415 S HALSTED ST | Owned by City - | B1-2 | 11 BRIDGEPORT | Unverified | - |
| 20-09-100-044-0000 | 4701 S HALSTED ST | Owned by City - | B3-1 | 11 NEW CITY | Unverified | |
| 20-09-103-036-0000 | 728 W 48TH ST | Owned by City - | RS-3 | 11 NEW CITY | Unverified | |
| 17-29-407-007-0000 | 2534 S ARCHER AVE | Owned by City - | PMD 11 | 11 BRIDGEPORT | Unverified | _ |
| 17-29-407-008-0000 | 2532 S ARCHER AVE | Owned by City - | PMD 11 | 11 BRIDGEPORT | Unverified | _ |
| 17-34-404-088-0000 | 536 W 28TH ST | Owned by City - | RS-3 | 11 BRIDGEPORT | Unverified | _ |
| 17-32-404-026-0000 | 3518 S HALSTED ST | Owned by City Y | B3-3 | 11 BRIDGEPORT | Unverified | |
| 17-29-407-011-0000 | 2520 S ARCHER AVE | Owned by City - | PMD 11 | 11 BRIDGEPORT | Verified | 12/11/1987 - |
| 17-29-407-011-0000 | 2012 S CANALPORT AVE | Owned by City - | RT-4 | 11 LOWER WEST SIDE | Unverified | 12/11/150/ - |
| | 2500 S ARCHER AVE | Owned by City - | C1-2 | 11 BRIDGEPORT | Unverified | - |
| 17-29-407-015-0000 20-04-313-047-0000 | 4459 S UNION AVE | Owned by City - | RS-3 | 11 NEW CITY | Unverified | - |
| | | | | | | 2/40/4007 |
| 17-20-445-019-0000 | 2108 S HALSTED ST | Owned by City - | M1-2 | 11 LOWER WEST SIDE | Verified | 2/10/1987 - |
| 20-04-116-018-0000 | 442 W ROOT ST | Owned by City - | C1-5 | 11 NEW CITY | Unverified | - |
| 20-04-106-003-0000 | 4022 S EMERALD AVE | Owned by City - | PMD 8 | 11 NEW CITY | Unverified | |
| 20-05-200-081-0000 | 4150 S HALSTED ST | Owned by City Y | M2-3 | 11 NEW CITY | Verified | 2/17/2000 - |
| 17-33-100-017-0000 | 3153 S HALSTED ST | Owned by City - | B1-2 | 11 BRIDGEPORT | Unverified | - |
| 17-33-100-014-0000 | 3147 S HALSTED ST | Owned by City - | B1-2 | 11 BRIDGEPORT | Unverified | |
| 20-04-322-014-0000 | 531 W 45TH ST | Owned by City - | RS-3 | 11 NEW CITY | Unverified | - |
| 17-29-304-001-0000 | 1449 W FULLER ST | Owned by City - | POS-2 | 11 BRIDGEPORT | Unverified | |
| 17-32-223-040-0000 | 3410 S HALSTED ST | Owned by City - | B1-2 | 11 BRIDGEPORT | Unverified | _ |
| 17-29-407-012-0000 | 2516 S ARCHER AVE | Owned by City - | C1-2 | 11 BRIDGEPORT | Unverified | - |
| 20-04-100-014-0000 | 3901 S HALSTED ST | Owned by City - | M2-3 | 11 NEW CITY | Unverified | - |
| 17-33-304-002-0000 | 3535 S WALLACE ST | Owned by City - | RS-3 | 11 BRIDGEPORT | Partially Verified | - |
| 1, 33 30T 004 0000 | 3539 S WALLACE ST | | RS-3 | | | _ |
| 17-33-304-004 0000 | C SAMPINCE OF | Owned by City - Owned by City - | | 11 BRIDGEPORT | Partially Verified | |
| 17-33-304-004-0000 | | | RS-3 | 11 BRIDGEPORT | Unverified | - |
| 17-32-213-005-0000 | 3239 S MORGAN ST | | RS-3 | 11 NEW CITY | Unverified | - |
| 17-32-213-005-0000 20-04-320-001-0000 | 3239 S MORGAN ST 4501 S UNION AVE | Owned by City - | 86 - | | Unverified | - |
| 17-32-213-005-0000 20-04-320-001-0000 20-09-103-010-0000 | 3239 S MORGAN ST 4501 S UNION AVE 745 W 47TH PL | Owned by City - Owned by City - | RS-3 | 11 NEW CITY | | |
| 17-32-213-005-0000 20-04-320-001-0000 20-09-103-010-0000 20-04-122-007-0000 | 3239 S MORGAN ST 4501 S UNION AVE 745 W 47TH PL 441 W ROOT ST | Owned by City - Owned by City - Owned by City - | RS-3 | 11 FULLER PARK | Partially Verified | - |
| 17-32-213-005-0000 20-04-320-001-0000 20-09-103-010-0000 | 3239 S MORGAN ST 4501 S UNION AVE 745 W 47TH PL | Owned by City - Owned by City - | | | | |
| 17-32-213-005-0000 20-04-320-001-0000 20-09-103-010-0000 20-04-122-007-0000 | 3239 S MORGAN ST 4501 S UNION AVE 745 W 47TH PL 441 W ROOT ST | Owned by City - Owned by City - Owned by City - | RS-3 | 11 FULLER PARK | Partially Verified | |
| 17-32-213-005-0000 20-04-320-001-0000 20-09-103-010-0000 20-04-122-007-0000 17-29-407-014-0000 | 3239 S MORGAN ST 4501 S UNION AVE 745 W 47TH PL 441 W ROOT ST 2506 S ARCHER AVE | Owned by City - Owned by City - Owned by City - Owned by City - | RS-3 C1-2 | 11 FULLER PARK 11 BRIDGEPORT | Partially Verified Unverified | · · · · · · · · · · · · · · · · · · · |
| 17-32-213-005-0000 20-04-320-001-0000 20-09-103-010-0000 20-04-122-007-0000 17-29-407-014-0000 17-32-404-019-0000 | 3239 S MORGAN ST 4501 S UNION AVE 745 W 47TH PL 441 W ROOT ST 2506 S ARCHER AVE 3520 S HALSTED ST | Owned by City - | RS-3 C1-2 B3-3 | 11 FULLER PARK 11 BRIDGEPORT 11 BRIDGEPORT | Partially Verified Unverified Unverified | |
| 17-32-213-005-0000 20-04-320-001-0000 20-09-103-010-0000 20-04-122-007-0000 17-29-407-014-0000 17-32-404-019-0000 17-28-231-073-0000 | 3239 S MORGAN ST 4501 S UNION AVE 745 W 47TH PL 441 W ROOT ST 2506 S ARCHER AVE 3520 S HALSTED ST 2524 S WENTWORTH AVE | Owned by City - | RS-3 C1-2 B3-3 PD 81 | 11 FULLER PARK 11 BRIDGEPORT 11 BRIDGEPORT 11 ARMOUR SQUARE | Partially Verified Unverified Unverified Unverified | 10/4/2017 - |
| 17-32-213-005-0000 20-04-320-001-0000 20-09-103-010-0000 20-04-122-007-0000 17-29-407-014-0000 17-32-404-019-0000 17-28-231-073-0000 20-05-102-025-0000 20-05-104-005-0000 | 3239 S MORGAN ST 4501 S UNION AVE 745 W 47TH PL 441 W ROOT ST 2506 S ARCHER AVE 3520 S HALSTED ST 2524 S WENTWORTH AVE 4059 S PACKERS AVE 1530 W 415T ST | Owned by City - | RS-3 C1-2 B3-3 PD 81 PMD 8 PMD 8 | 11 FULLER PARK 11 BRIDGEPORT 11 BRIDGEPORT 11 ARMOUR SQUARE 11 NEW CITY 11 NEW CITY | Partially Verified Unverified Unverified Unverified Unverified Verified | |
| 17-32-213-005-0000 20-04-320-001-0000 20-09-103-010-0000 20-04-122-007-0000 17-29-407-014-0000 17-32-404-019-0000 17-28-231-073-0000 20-05-102-025-0000 20-05-104-006-0000 17-29-407-013-0000 | 3239 S MORGAN ST 4501 S UNION AVE 745 W 47TH PL 441 W ROOT ST 2506 S ARCHER AVE 3520 S HALSTED ST 2524 S WENTWORTH AVE 4059 S PACKERS AVE 1530 W 415T ST 2512 S ARCHER AVE | Owned by City - | RS-3 C1-2 B3-3 PD 81 PMD 8 PMD 8 C1-2 | 11 FULLER PARK 11 BRIDGEPORT 11 BRIDGEPORT 11 ARMOUR SQUARE 11 NEW CITY 11 NEW CITY 11 BRIDGEPORT | Partially Verified Unverified Unverified Unverified Unverified Verified Unverified | |
| 17-32-213-005-0000 20-04-320-001-0000 20-09-103-010-0000 20-04-122-007-0000 17-29-407-014-0000 17-32-404-019-0000 17-28-231-073-0000 20-05-102-025-0000 20-05-104-006-0000 17-29-407-013-0000 20-09-103-037-0000 | 3239 S MORGAN ST 4501 S UNION AVE 74S W 47TH PL 441 W ROOT ST 2506 S ARCHER AVE 3520 S HALSTED ST 2524 S WENTWORTH AVE 4059 S PACKERS AVE 1530 W 41ST ST 2512 S ARCHER AVE 724 W 48TH ST | Owned by City - | RS-3 C1-2 B3-3 PD 81 PMD 8 PMD 8 C1-2 RS-3 | 11 FULLER PARK 11 BRIDGEPORT 11 BRIDGEPORT 11 ARMOUR SQUARE 11 NEW CITY 11 NEW CITY 11 BRIDGEPORT 11 NEW CITY | Partially Verified Unverified Unverified Unverified Unverified Verified Unverified Unverified | |
| 17-32-213-005-0000 20-04-320-001-0000 20-04-122-007-0000 17-29-407-014-0000 17-32-404-019-0000 17-32-404-019-0000 17-28-231-073-0000 20-05-104-005-0000 17-29-407-013-0000 20-09-103-037-0000 17-33-322-044-0000 | 3239 S MORGAN ST 4501 S UNION AVE 745 W 47TH PL 441 W ROOT ST 2506 S ARCHER AVE 3520 S HALSTED ST 2524 S WENTWORTH AVE 4059 S PACKERS AVE 1530 W 41ST ST 2512 S ARCHER AVE 724 W 48TH ST 3856 S UNION AVE | Owned by City - | RS-3 C1-2 B3-3 PD 81 PMD 8 PMD 8 C1-2 RS-3 M1-2 | 11 FULLER PARK 11 BRIDGEPORT 11 BRIDGEPORT 11 ARMOUR SQUARE 11 NEW CITY 11 NEW CITY 11 BRIDGEPORT 11 NEW CITY 11 BRIDGEPORT | Partially Verified Unverified | |
| 17-32-213-005-0000 20-04-320-001-0000 20-09-103-010-0000 20-04-122-007-0000 17-29-407-014-0000 17-28-231-073-0000 20-05-102-025-0000 20-05-104-006-0000 17-29-407-013-0000 20-09-103-037-0000 17-33-3128-013-0000 17-33-118-013-0000 | 3239 S MORGAN ST 4501 S UNION AVE 745 W 47TH PL 441 W ROOT ST 2506 S ARCHER AVE 3520 S HALSTED ST 2524 S WENTWORTH AVE 4059 S PACKERS AVE 1530 W 41ST ST 2512 S ARCHER AVE 724 W 48TH ST 3856 S UNION AVE 3435 S HALSTED ST | Owned by City - | RS-3 C1-2 B3-3 PD 81 PMD 8 PMD 8 C1-2 RS-3 M1-2 B1-3 | 11 FULLER PARK 11 BRIDGEPORT 11 BRIDGEPORT 11 ARMOUR SQUARE 11 NEW CITY 11 NEW CITY 11 BRIDGEPORT 11 NEW CITY 11 BRIDGEPORT 11 BRIDGEPORT 11 BRIDGEPORT | Partially Verified Unverified Unverified Unverified Unverified Verified Unverified Unverified Partially Verified Unverified | |
| 17-32-213-005-0000 20-04-320-001-0000 20-04-122-007-0000 17-29-407-014-0000 17-32-404-019-0000 17-32-404-019-0000 17-28-231-073-0000 20-05-104-005-0000 17-29-407-013-0000 20-09-103-037-0000 17-33-322-044-0000 | 3239 S MORGAN ST 4501 S UNION AVE 745 W 47TH PL 441 W ROOT ST 2506 S ARCHER AVE 3520 S HALSTED ST 2524 S WENTWORTH AVE 4059 S PACKERS AVE 1530 W 41ST ST 2512 S ARCHER AVE 724 W 48TH ST 3856 S UNION AVE | Owned by City - | RS-3 C1-2 B3-3 PD 81 PMD 8 PMD 8 C1-2 RS-3 M1-2 | 11 FULLER PARK 11 BRIDGEPORT 11 BRIDGEPORT 11 ARMOUR SQUARE 11 NEW CITY 11 NEW CITY 11 BRIDGEPORT 11 NEW CITY 11 BRIDGEPORT | Partially Verified Unverified | |

| 17-32-208-006-0000 | 3102 S HALSTED ST | Owned by City - | B3-2 | 11 BRIDGEPORT | Unverified | - |
|---------------------------------------------------------------------------------------------------------------------------------------------------------------------------------------------------------------------------------------------------------------------------------------------------------------------------------------------------------------------------------------------------------------------------------------------------------------------------------------------------------------------------------------------------------------------------------------------------------------------------------------------------------------------------------------------------------------------------------------------------------------------------------------------------------------------------------------------------------------------------------------------------------------------------------------------------------------------------------------------------------------------------------------------------------------------------------------------------------------------------------------------------------------------------------------------------------------------------------------------------------------------------------------------------------------------------------------------------------------------------------------------------------------------------------------------------------------------------------------------------------------------------------------------------------------------------------------------------------------------------------------------------------------------------------------------------------------------------------------------------------------------------------------------------------------------------------------------------------------------------------------------------------------------------------------------------|--------------------------------------------------------------------------------------------------------------------------------------------------------------------------------------------------------------------------------------------------------------------------------------------------------------------------------------------------------------------------------------------------------------------------------------------------------------------------------------------------------------------------------------------------------------------------------------------------------------------------------------------------------------------------------------------------------------------------------------------------------------------------------------------------------------------------------------------------------------------------------------------------------------------------------------------------------------------------------------------------------------------------------------------------------------------------------------------------------------------------------------------------------------------------------------------------------------------------------------------------------------------------------------------------------------------------------------------------------------------------------------------------------------------------------------------------------------------------------------------------------------------------------------------------------------------------------------------------------------------------------------------------------------------------------------------------------------------------------------------------------------------------------------------------------------------------------------------------------------------------------------------------------------------------------------------------------------------------------------------------------------------------------------------------------------------------------------------------------------------------------|--------------------------------------------------------------------------------------------------------------------------------------------------------------------------------------------------------------------------------------------------------------------------------------------------------------------------------------------------------------------------------------------------------------------------------------------------------------------------------------------------------------------------------------------------------------------------------------------------------------------------------------------------------------------------------------------------------------------------------------------------------------------------------------------------------------------------------------------------------------------------------------------------------------------------------------------------------------------------------------------------------------------------------------------------------------------------------------------------------------------------------------------------------------------------------------------------------------------------------------------------------------------------------------------------------------------------------------------------------------------------------------------------------------------------------------------------------------------------------------------------------------------------------------------------------------------------------------------------------------------------------------------------------------------------------------------------------------------------------------------------------------------------------------------------------------------------------------------------------------------------------------------------------------------------------------------------------------------------------------------------------------------------------------------------------------------------------------------------------------------------------|---------------------------------------------------------------------------------------------|--------------------------------------------------------------------------------------------------------------------------------------------------------------------------------------------------------------------------------------------------------------------------------------------------------------------------------------------------------------------------------------------------------------------------------------------------------------------------------------------------------------------------------------------------------------------------------------------------------------------------------------------------------------------------------------------------------------------------------------------------------------------------------------------------------------------------------------------------------------------------------------------------------------------------------------------------------------------------------------------------------------------------------------------------------------------------------------------------------------------------------------------------------------------------------------------------------------------------------------------------------------------------------------------------------------------------------------------------------------------------------------------------------------------------------------------------------------------------------------------------------------------------------------------------------------------------------------------------------------------------------------------------------------------------------------------------------------------------------------------------------------------------------------------------------------------------------------------------------------------------------------------------------------------------------------------------------------------------------------------------------------------------------------------------------------------------------------------------------------------------------|-------------------------------------------------------------------------------------------------------------------------------------------------------------------------------------------------------------------------------------------------------------------------------------------------------------------------------------------------------------------------------------------------------------------------------------------------------------------------------------------------------------------------------------------------------------------------------------------------------------------------------------------------------------------------------------------------------------------------------------------------------------------------------------------------------------------------------------------------------------------|----------------------------------|
| 20-04-106-006-0000 | 4023 S HALSTED ST | Owned by City - | PMD 8 | 11 NEW CITY | Partially Verified | - |
| 20-09-103-035-0000 | 730 W 48TH ST | Owned by City - | RS-3 | 11 NEW CITY | Partially Verified | - |
| 20-04-115-031-0000 | 534 W ROOT ST | Owned by City - | RT-4 | 11 NEW CITY | Partially Verified | - |
| 20-05-200-105-0000 | 4512 S HALSTED ST | Owned by City - | PMD 8 | 11 NEW CITY | Partially Verified | - |
| 20-04-120-004-0000 | 615 W ROOT ST | Owned by City - | C1-5 | 11 NEW CITY | Partially Verified | - |
| 20-04-319-001-0000 | 4503 S HALSTED ST | Owned by City - | B3-2 | 11 NEW CITY | Partially Verified | - |
| 17-32-208-005-0000 | 3100 S HALSTED ST | Owned by City - | B3-2 | 11 BRIDGEPORT | Unverified | - |
| 20-09-105-003-0000 | 745 W 48TH ST | Owned by City - | RS-3 | 11 NEW CITY | Unverified | - |
| 17-32-208-007-0000 | 3106 S HALSTED ST | Owned by City - | B3-2 | 11 BRIDGEPORT | Unverified | - |
| 20-09-106-017-0000 | 633 W 48TH ST | Owned by City - | RS-3 | 11 NEW CITY | Partially Verified | - |
| 17-28-125-029-0000 | 3019 S LOWE AVE | Owned by City - | RS-3 | 11 BRIDGEPORT | Partially Verified | - |
| 20-04-106-007-0000 | 4010 S EMERALD AVE | Owned by City - | PMD 8 | 11 NEW CITY | Partially Verified | = = |
| 20-05-200-114-0000 | 4512 S HALSTED ST | Owned by City - | PMD 8 | 11 NEW CITY | Partially Verified | = = |
| 20-05-200-156-0000 | 4600 S HALSTED ST | Owned by City - | PMD 8 | 11 NEW CITY | Partially Verified | - |
| 17-33-322-043-0000 | 3854 S UNION AVE | Owned by City - | M1-2 | 11 BRIDGEPORT | Partially Verified | - |
| 20-09-103-044-0000 | 4748 S UNION AVE | Owned by City - | RS-3 | 11 NEW CITY | Partially Verified | - |
| 20-04-106-005-0000 | 4025 S HALSTED ST | Owned by City - | PMD 8 | 11 NEW CITY | Partially Verified | - |
| 20-09-101-049-0000 | 642 W 47TH PL | Owned by City - | RS-3 | 11 NEW CITY | Unverified | - |
| 20-05-200-095-0000 | 4512 S HALSTED ST | Owned by City - | PMD 8 | 11 NEW CITY | Partially Verified | - |
| 17-28-125-030-0000 | 3021 S LOWE AVE | Owned by City - | RS-3 | 11 BRIDGEPORT | Partially Verified | - |
| 20-04-319-002-0000 | 4506 S HALSTED ST | Owned by City - | PMD 8 | 11 NEW CITY | Partially Verified | - |
| 20-09-105-011-0000 | 725 W 48TH ST | Owned by City - | RS-3 | 11 NEW CITY | Partially Verified | - |
| 16-25-219-016-0000 | 2617 W LUTHER ST | Owned by City - | RT-4 | 12 SOUTH LAWNDALE | Unverified | - |
| 16-25-109-045-0000 | 2358 S WHIPPLE ST | Owned by City Y | RT-4 | 12 SOUTH LAWNDALE | Verified | 12/20/1905 - |
| 16-26-207-036-0000 | 2238 S KEDZIE AVE | Owned by City - | B3-2 | 12 SOUTH LAWNDALE | Partially Verified | - |
| 17-31-213-017-0000 | 3160 S ROBINSON ST | Owned by City - | POS-2 | 12 MCKINLEY PARK | Unverified | - |
| 17-31-216-019-0000 | 3400 S ARCHER AVE | Owned by City - | C2-2 | 12 MCKINLEY PARK | Unverified | - |
| 20-06-400-008-0000 | 1928 W 46TH ST | Owned by City - | C3-2 | 12 NEW CITY | Verified | 1/10/2008 - |
| 16-23-221-014-0000 | 2433 S CHRISTIANA AVE | Owned by City - | RT-4 | 12 SOUTH LAWNDALE | Partially Verified | - |
| 16-25-100-010-0000 | 2221 S KEDZIE AVE | Owned by City - | B3-2 | 12 SOUTH LAWNDALE | Partially Verified | - |
| 16-36-417-036-0000 | 2716 W 38TH ST | Owned by City - | RS-3 | 12 BRIGHTON PARK | Unverified | - |
| 20-06-100-122-0000 | 2001 W PERSHING RD | Owned by City Y | M2-3 | 12 NEW CITY | Verified | 12/15/1998 - |
| 16-24-413-017-0000 | 1920 S FAIRFIELD AVE | Owned by City - | RS-3 | 12 SOUTH LAWNDALE | Unverified | - |
| 16-25-128-013-0000 | 2831 W 25TH PL | Owned by City - | RT-4 | 12 SOUTH LAWNDALE | Verified | 3/15/1995 - |
| 16-25-219-014-0000 | 2623 W LUTHER ST | Owned by City - | RT-4 | 12 SOUTH LAWNDALE | Unverified | - |
| 16-26-228-004-0000 | 2509 S HOMAN AVE | Owned by City - | RT-4 | 12 SOUTH LAWNDALE | Unverified | - |
| 16-24-422-037-0000 | 2720 W CERMAK RD | Owned by City Y | B3-2 | 12 SOUTH LAWNDALE | Unverified | - |
| 16-25-219-015-0000 | 2621 W LUTHER ST | Owned by City - | RT-4 | 12 SOUTH LAWNDALE | Unverified | - |
| 17-31-213-016-0000 | 3158 S ROBINSON ST | Owned by City - | POS-2 | 12 MCKINLEY PARK | Unverified | - |
| 17-31-213-018-0000 | 3162 S ROBINSON ST | Owned by City - | POS-2 | 12 MCKINLEY PARK | Unverified | - |
| 16-25-106-032-0000 | 2866 W 23RD ST | Owned by City - | RT-4 | 12 SOUTH LAWNDALE | Unverified | |
| 16-25-213-037-0000 | 2622 W 24TH PL | Owned by City - | RT-4 | 12 SOUTH LAWNDALE | Unverified | |
| 16-25-219-020-0000 | 2609 W LUTHER ST | Owned by City - | RT-4 | 12 SOUTH LAWNDALE | Unverified | |
| 16-25-219-029-0000 | 2640 W 25TH ST | Owned by City - | RT-4 | 12 SOUTH LAWNDALE | Unverified | |
| 16-25-218-028-0000 | 2658 W LUTHER ST | Owned by City - | RT-4 | 12 SOUTH LAWNDALE | Unverified | - |
| 16-25-218-045-0000 | 2616 W LUTHER ST | Owned by City - | RT-4 | 12 SOUTH LAWNDALE | Unverified | - |
| 16-36-204-002-0000 | 2445 W 34TH PL | Owned by City - | RS-3 | 12 MCKINLEY PARK | Unverified | - |
| 16-36-315-024-0000 | | | M1-2 | | Verified | 1/25/1999 - |
| 10 30 313 024 0000 | 2900 W 38TH ST | Owned by City - | | 12 BRIGHTON PARK | | |
| 17-31-229-041-0000 | 1644 W 35TH ST | Owned by City - | RS-3 | 12 MCKINLEY PARK | Verified | 3/2/1995 - |
| | | | RS-3 POS-2 | | Verified Unverified | |
| 17-31-229-041-0000 17-31-213-014-0000 16-36-203-017-0000 | 1644 W 35TH ST 3154 S ROBINSON ST 2438 W 34TH PL | Owned by City - Owned by City - Owned by City - | RS-3 POS-2 RS-3 | 12 MCKINLEY PARK 12 MCKINLEY PARK 12 MCKINLEY PARK | Verified Unverified Partially Verified | |
| 17-31-229-041-0000 17-31-213-014-0000 16-36-203-017-0000 16-24-315-014-0000 | 1644 W 35TH ST 3154 S ROBINSON ST 2438 W 34TH PL 2860 W CERMAK RD | Owned by City - Owned by City - Owned by City - Owned by City - | RS-3 POS-2 RS-3 B3-2 | 12 MCKINLEY PARK 12 MCKINLEY PARK 12 MCKINLEY PARK 12 SOUTH LAWNDALE | Verified Unverified Partially Verified Unverified | 3/2/1995 - - - - |
| 17-31-229-041-0000 17-31-213-014-0000 16-36-203-017-0000 16-24-315-014-0000 19-22-108-012-0000 | 1644 W 35TH ST 3154 S ROBINSON ST 2438 W 34TH PL 2860 W CERMAK RD 6429 S CICERO AVE | Owned by City - | RS-3 POS-2 RS-3 B3-2 B1-1 | 12 MCKINLEY PARK 12 MCKINLEY PARK 12 MCKINLEY PARK 12 SOUTH LAWNDALE 13 CLEARING | Verified Unverified Partially Verified Unverified Verified | 3/2/1995 1/15/2009 - |
| 17-31-229-041-0000 17-31-213-014-0000 16-36-203-017-0000 16-24-315-014-0000 19-22-108-012-0000 19-22-108-043-0000 | 1644 W 35TH ST 3154 S ROBINSON ST 2438 W 34TH PL 2860 W CERMAK RD 6429 S CICERO AVE 6411 S CICERO AVE | Owned by City - | RS-3 POS-2 RS-3 B3-2 B1-1 B1-1 | 12 MCKINLEY PARK 12 MCKINLEY PARK 12 MCKINLEY PARK 12 SOUTH LAWNDALE 13 CLEARING 13 CLEARING | Verified Unverified Partially Verified Unverified Verified Verified | 3/2/1995 1/15/2009 - 1/15/2009 - |
| 17-31-229-041-0000 17-31-213-014-0000 16-36-203-017-0000 16-24-315-014-0000 19-22-108-012-0000 19-22-108-003-0000 19-22-108-008-0000 | 1644 W 35TH ST 3154 S ROBINSON ST 2438 W 34TH PL 2860 W CERMAK RD 6429 S CICERO AVE 6411 S CICERO AVE 6419 S CICERO AVE | Owned by City - | RS-3 POS-2 RS-3 B3-2 B1-1 B1-1 | 12 MCKINLEY PARK 12 MCKINLEY PARK 12 MCKINLEY PARK 12 SOUTH LAWNDALE 13 CLEARING 13 CLEARING 13 CLEARING | Verified Unverified Partially Verified Unverified Verified Verified Verified | 3/2/1995 |
| 17-31-229-041-0000 17-31-213-014-0000 16-36-203-017-0000 16-24-315-014-0000 19-22-108-012-0000 19-22-108-008-0000 19-22-108-008-0000 19-22-108-007-0000 | 1644 W 35TH ST 3154 S ROBINSON ST 2438 W 34TH PL 2860 W CERMAK RD 6429 S CICERO AVE 6411 S CICERO AVE 6419 S CICERO AVE 6417 S CICERO AVE | Owned by City - | RS-3 POS-2 RS-3 B3-2 B1-1 B1-1 B1-1 | 12 MCKINLEY PARK 12 MCKINLEY PARK 12 MCKINLEY PARK 12 SOUTH LAWNDALE 13 CLEARING 13 CLEARING 13 CLEARING 13 CLEARING | Verified Unverified Partially Verified Unverified Verified Verified Verified Verified | 3/2/1995 |
| 17-31-229-041-0000 17-31-213-0114-0000 16-36-203-017-0000 16-24-315-014-0000 19-22-108-012-0000 19-22-108-043-0000 19-22-108-007-0000 19-22-108-007-0000 19-21-109-005-0000 | 1644 W 35TH ST 3154 S ROBINSON ST 2438 W 34TH PL 2860 W CERMAK RD 6429 S CICERO AVE 6411 S CICERO AVE 6419 S CICERO AVE 6417 S CICERO AVE 6411 S CICERO AVE 6411 S CENTRAL AVE | Owned by City | RS-3 POS-2 RS-3 B3-2 B1-1 B1-1 B1-1 B1-1 | 12 MCKINLEY PARK 12 MCKINLEY PARK 12 MCKINLEY PARK 12 SOUTH LAWNDALE 13 CLEARING 13 CLEARING 13 CLEARING 13 CLEARING 13 CLEARING 13 CLEARING | Verified Unverified Partially Verified Unverified Verified Verified Verified Verified Verified Partially Verified | 3/2/1995 |
| 17-31-229-041-0000 17-31-213-014-0000 16-36-203-017-0000 16-24-315-014-0000 19-22-108-012-0000 19-22-108-043-0000 19-22-108-007-0000 19-22-108-007-0000 19-22-108-007-0000 19-22-108-010-00000 | 1644 W 35TH ST 3154 S ROBINSON ST 2438 W 34TH PL 2860 W CERMAK RD 6429 S CICERO AVE 6411 S CICERO AVE 6419 S CICERO AVE 6417 S CICERO AVE 6417 S CICERO AVE 6417 S CICERO AVE 6411 S CENTRAL AVE 6425 S CICERO AVE | Owned by City | RS-3 POS-2 RS-3 B3-2 B1-1 B1-1 B1-1 B1-1 B1-1 | 12 MCKINLEY PARK 12 MCKINLEY PARK 12 MCKINLEY PARK 12 SOUTH LAWNDALE 13 CLEARING | Verified Unverified Partially Verified Unverified Verified Verified Verified Verified Verified Verified Verified Verified | 3/2/1995 |
| 17-31-229-041-0000 17-31-213-014-0000 16-36-203-017-0000 16-24-315-014-0000 19-22-108-012-0000 19-22-108-003-0000 19-22-108-0000 19-22-108-00000 19-21-109-005-0000 19-22-108-010-0000 19-22-108-010-0000 19-22-108-010-0000 | 1644 W 35TH ST 3154 S ROBINSON ST 2438 W 34TH PL 2860 W CERMAK RD 6429 S CICERO AVE 6411 S CICERO AVE 6417 S CICERO AVE 6417 S CICERO AVE 6417 S CICERO AVE 6418 S CICERO AVE 6413 S CICERO AVE 6413 S CICERO AVE | Owned by City | RS-3 POS-2 RS-3 B3-2 B1-1 B1-1 B1-1 B1-1 B1-1 B1-1 B1-1 | 12 MCKINLEY PARK 12 MCKINLEY PARK 12 MCKINLEY PARK 12 SOUTH LAWNDALE 13 CLEARING | Verified Unverified Partially Verified Unverified Verified | 3/2/1995 |
| 17-31-229-041-0000 17-31-213-014-0000 16-36-203-017-0000 16-24-315-014-0000 19-22-108-012-0000 19-22-108-0000 19-22-108-0000 19-22-108-0000 19-22-108-0000 19-22-108-010-0000 19-22-108-010-0000 19-22-108-013-0000 19-22-108-013-0000 | 1644 W 35TH ST 3154 S ROBINSON ST 2438 W 34TH PL 2860 W CERMAK RD 6429 S CICERO AVE 6411 S CICERO AVE 6411 S CICERO AVE 6415 CICERO AVE 6417 S CICERO AVE 6415 S CICERO AVE 6425 S CICERO AVE 6425 S CICERO AVE 6433 S CICERO AVE 6436 S CICERO AVE | Owned by City | RS-3 POS-2 RS-3 B3-2 B1-1 B1-1 B1-1 B1-1 B1-1 B1-1 B1-1 B1 | 12 MCKINLEY PARK 12 MCKINLEY PARK 12 MCKINLEY PARK 12 SOUTH LAWNDALE 13 CLEARING | Verified Unverified Partially Verified Unverified Verified Verified Verified Verified Verified Verified Verified Verified Unverified Unverified Unverified | 3/2/1995 |
| 17-31-229-041-0000 17-31-213-014-0000 16-36-203-017-0000 16-24-315-014-0000 19-22-108-012-0000 19-22-108-043-0000 19-22-108-009-0000 19-22-108-009-0000 19-22-108-019-0000 19-22-108-019-0000 19-22-108-019-0000 19-22-108-019-0000 19-22-108-019-0000 19-22-108-019-0000 | 1644 W 35TH ST 3154 S ROBINSON ST 2438 W 34TH PL 2860 W CERMAK RD 6429 S CICERO AVE 6411 S CICERO AVE 6419 S CICERO AVE 6417 S CICERO AVE 6417 S CICERO AVE 6413 S CENTRAL AVE 6425 S CICERO AVE 6433 S CICERO AVE 6436 S CICERO AVE 6437 S CICERO AVE 6437 S CICERO AVE 6437 S CICERO AVE | Owned by City | RS-3 POS-2 RS-3 B3-2 B1-1 B1-1 B1-1 B1-1 B1-1 B1-1 B1-1 B1 | 12 MCKINLEY PARK 12 MCKINLEY PARK 12 MCKINLEY PARK 12 SOUTH LAWNDALE 13 CLEARING | Verified Unverified Partially Verified Unverified Verified Unverified Unverified Verified | 3/2/1995 |
| 17-31-229-041-0000 17-31-213-014-0000 16-36-203-017-0000 16-24-315-014-0000 19-22-108-012-0000 19-22-108-003-0000 19-22-108-003-0000 19-22-108-005-0000 19-22-108-010-0000 19-22-108-010-0000 19-22-108-010-0000 19-22-108-010-0000 19-22-108-011-0000 19-22-203-041-0000 19-22-203-030-0000 | 1644 W 35TH ST 3154 S ROBINSON ST 2438 W 34TH PL 2860 W CERMAK RD 6429 S CICERO AVE 6411 S CICERO AVE 6413 S CICERO AVE 6413 S CICERO AVE 6418 C CICERO AVE 6425 S CICERO AVE 6433 S CICERO AVE 6436 S CICERO AVE 5616 W 63RD PL 6427 S CICERO AVE 5624 W 63RD PL | Owned by City | RS-3 POS-2 RS-3 B3-2 B1-1 B1-1 B1-1 B1-1 B1-1 B1-1 B1-1 B1 | 12 MCKINLEY PARK 12 MCKINLEY PARK 12 MCKINLEY PARK 12 SOUTH LAWNDALE 13 CLEARING | Verified Unverified Partially Verified Unverified Verified Verified Verified Verified Verified Verified Verified Verified Verified Unverified Unverified Unverified Unverified | 3/2/1995 |
| 17-31-229-041-0000 17-31-213-014-0000 16-36-203-017-0000 16-24-315-014-0000 19-22-108-012-0000 19-22-108-043-0000 19-22-108-0000 19-22-108-0000 19-22-108-0000 19-22-108-010-0000 19-22-108-010-0000 19-22-108-010-0000 19-22-108-010-0000 19-22-108-010-0000 19-22-108-010-0000 19-22-108-010-0000 19-22-108-010-0000 19-22-108-010-0000 | 1644 W 35TH ST 3154 S ROBINSON ST 2438 W 34TH PL 2860 W CERMAK RD 6429 S CICERO AVE 6411 S CICERO AVE 6411 S CICERO AVE 6417 S CICERO AVE 6417 S CICERO AVE 6417 S CICERO AVE 6418 CENTRAL AVE 6425 S CICERO AVE 6433 S CICERO AVE 5616 W 63RD PL 6427 S CICERO AVE 5624 W 63RD PL 6423 S CICERO AVE | Owned by City | RS-3 POS-2 RS-3 B3-2 B1-1 B1-1 B1-1 B1-1 B1-1 B1-1 B1-1 B1 | 12 MCKINLEY PARK 12 MCKINLEY PARK 12 MCKINLEY PARK 12 SOUTH LAWNDALE 13 CLEARING | Verified Unverified Partially Verified Unverified Verified Verified Verified Verified Verified Verified Verified Verified Unverified Unverified Unverified Unverified Unverified Verified | 3/2/1995 |
| 17-31-229-041-0000 17-31-213-014-0000 16-36-203-017-0000 16-24-315-014-0000 19-22-108-012-0000 19-22-108-043-0000 19-22-108-009-0000 19-22-108-009-0000 19-22-108-019-0000 19-22-108-019-0000 19-22-108-019-0000 19-22-108-019-0000 19-22-108-019-0000 19-22-108-019-0000 19-22-108-019-0000 19-22-108-019-0000 19-21-109-044-0000 | 1644 W 35TH ST 3154 S ROBINSON ST 2438 W 34TH PL 2860 W CERMAK RD 6429 S CICERO AVE 6411 S CICERO AVE 6419 S CICERO AVE 6417 S CICERO AVE 6417 S CICERO AVE 6413 S CENTRAL AVE 6425 S CICERO AVE 6433 S CICERO AVE 6433 S CICERO AVE 6436 W 63RD PL 6427 S CICERO AVE 5624 W 63RD PL 6423 S CICERO AVE 5621 S CICERO AVE | Owned by City | RS-3 POS-2 RS-3 B3-2 B1-1 B1-1 B1-1 B1-1 B1-1 B1-1 B1-1 B1 | 12 MCKINLEY PARK 12 MCKINLEY PARK 12 MCKINLEY PARK 12 SOUTH LAWNDALE 13 CLEARING | Verified Unverified Partially Verified Unverified Verified Unverified Unverified Unverified Unverified Unverified Unverified Unverified | 3/2/1995 |
| 17-31-229-041-0000 17-31-213-014-0000 16-36-203-017-0000 16-24-315-014-0000 19-22-108-012-0000 19-22-108-003-0000 19-22-108-005-0000 19-22-108-005-0000 19-22-108-010-0000 19-22-108-010-0000 19-22-108-010-0000 19-22-108-010-0000 19-22-108-011-0000 19-22-108-011-0000 19-22-108-011-0000 19-22-108-011-0000 19-22-108-011-0000 19-21-109-044-0000 19-17-100-026-0000 | 1644 W 35TH ST 3154 S ROBINSON ST 2438 W 34TH PL 2860 W CERMAK RD 6429 S CICERO AVE 6411 S CICERO AVE 6411 S CICERO AVE 6411 S CICERO AVE 6417 S CICERO AVE 6411 S CICERO AVE 6411 S CICERO AVE 6411 S CICERO AVE 6411 S CICERO AVE 6425 S CICERO AVE 6425 S CICERO AVE 6426 W 63RD PL 6427 S CICERO AVE 5614 W 63RD PL 6427 S CICERO AVE 5615 CICERO AVE 5615 S CICERO AVE 5615 S CICERO AVE | Owned by City | RS-3 POS-2 RS-3 83-2 81-1 81-1 81-1 81-1 81-1 81-1 81-1 81 | 12 MCKINLEY PARK 12 MCKINLEY PARK 12 MCKINLEY PARK 12 SOUTH LAWNDALE 13 CLEARING 13 CAPFIELD RIDGE 13 GARFIELD RIDGE | Verified Unverified Partially Verified Unverified Verified Verified Verified Verified Verified Verified Verified Verified Unverified Unverified Unverified Unverified Unverified Unverified Unverified Unverified Unverified | 3/2/1995 |
| 17-31-229-041-0000 17-31-213-014-0000 16-36-203-017-0000 16-24-315-014-0000 19-22-108-012-0000 19-22-108-043-0000 19-22-108-0000 19-22-108-0000 19-22-108-0000 19-22-108-010-0000 19-22-108-010-0000 19-22-108-010-0000 19-22-108-010-0000 19-22-108-010-0000 19-22-108-010-0000 19-21-108-010-0000 19-21-108-010-0000 19-21-108-00000 19-21-108-00000 19-21-108-00000 19-21-108-00000 19-21-109-044-0000 19-11-100-026-0000 19-20-203-031-0000 | 1644 W 35TH ST 3154 S ROBINSON ST 2438 W 34TH PL 2860 W CERMAK RD 6429 S CICERO AVE 6411 S CICERO AVE 6411 S CICERO AVE 6411 S CICERO AVE 6417 S CICERO AVE 6417 S CICERO AVE 6418 S CICERO AVE 6418 S CICERO AVE 6425 S CICERO AVE 6433 S CICERO AVE 5616 W 63RD PL 6427 S CICERO AVE 5624 W 63RD PL 6428 S CICERO AVE 5615 S CICERO AVE 5615 S CICERO AVE 5616 S CICERO AVE 5616 W 63RD PL | Owned by City | RS-3 POS-2 RS-3 B3-2 B1-1 B1-1 B1-1 B1-1 B1-1 B1-1 B1-1 B1 | 12 MCKINLEY PARK 12 MCKINLEY PARK 12 MCKINLEY PARK 12 SOUTH LAWNDALE 13 CLEARING 14 CLEARING 15 CARPIELD RIDGE 16 CLEARING 17 CLEARING 18 CARPIELD RIDGE 19 CLEARING | Verified Unverified Partially Verified Unverified Verified Verified Verified Verified Verified Verified Verified Verified Verified Unverified Unverified Unverified Unverified Unverified Unverified Unverified Unverified Unverified | 3/2/1995 |
| 17-31-229-041-0000 17-31-213-014-0000 16-36-203-017-0000 16-24-315-014-0000 19-22-108-012-0000 19-22-108-043-0000 19-22-108-007-0000 19-22-108-007-0000 19-22-108-007-0000 19-22-108-010-0000 19-22-108-010-0000 19-22-108-011-0000 19-22-108-011-0000 19-22-108-011-0000 19-20-203-0310-0000 19-15-109-044-0000 19-17-100-026-0000 19-17-100-026-0000 19-17-308-041-0000 | 1644 W 35TH ST 1154 S ROBINSON ST 2438 W 34TH PL 2860 W CERMAK RD 6429 S CICERO AVE 6411 S CICERO AVE 6419 S CICERO AVE 6419 S CICERO AVE 6417 S CICERO AVE 6417 S CICERO AVE 6413 S CENTRAL AVE 6425 S CICERO AVE 6433 S CICERO AVE 6433 S CICERO AVE 5616 W 63RD PL 6427 S CICERO AVE 5624 W 63RD PL 6423 S CICERO AVE 5633 S CICERO AVE 5633 S CICERO AVE 5633 S CICERO AVE 56436 W 63RD PL 6421 S CICERO AVE 5653 S NARRAGANSETT AVE 5650 W 63RD PL 6122 W 63RD PL | Owned by City | RS-3 POS-2 RS-3 B3-2 B1-1 B1-1 B1-1 B1-1 B1-1 B1-1 B1-1 B1 | 12 MCKINLEY PARK 12 MCKINLEY PARK 12 MCKINLEY PARK 12 SOUTH LAWNDALE 13 CLEARING | Verified Unverified Partially Verified Unverified Verified Unverified | 3/2/1995 |
| 17-31-229-041-0000 17-31-213-014-0000 16-36-203-017-0000 16-24-315-014-0000 19-22-108-012-0000 19-22-108-03-0000 19-22-108-005-0000 19-22-108-005-0000 19-22-108-010-0000 19-22-108-010-0000 19-22-108-010-0000 19-22-108-011-0000 19-22-108-011-0000 19-22-108-011-0000 19-22-108-011-0000 19-22-108-011-0000 19-21-109-044-0000 19-17-100-026-0000 19-19-19-19-19-044-0000 19-19-19-19-19-19-19-19-19-19-19-19-19-1 | 1644 W 35TH ST 3154 S ROBINSON ST 2438 W 34TH PL 2860 W CERMAK RD 6429 S CICERO AVE 6411 S CICERO AVE 6419 S CICERO AVE 6419 S CICERO AVE 6415 S CICERO AVE 6415 S CICERO AVE 6415 S CICERO AVE 6415 S CICERO AVE 6425 S CICERO AVE 6438 S CICERO AVE 5616 W 63RD PL 6427 S CICERO AVE 5624 W 63RD PL 6423 S CICERO AVE 5524 W 63RD PL 6423 S CICERO AVE 5531 S NARRAGANSETT AVE 5620 W 63RD PL 6122 W 60TH ST 4259 W 55TH ST | Owned by City | RS-3 POS-2 RS-3 B3-2 B1-1 B1-1 B1-1 B1-1 B1-1 B1-1 B1-1 B1 | 12 MCKINLEY PARK 12 MCKINLEY PARK 12 MCKINLEY PARK 12 SOUTH LAWNDALE 13 CLEARING 13 GARFIELD RIDGE 13 GARFIELD RIDGE 13 CLEARING 13 CLEARING 13 CLEARING 13 CLEARING | Verified Unverified Partially Verified Unverified Verified Verified Verified Verified Verified Verified Verified Verified Unverified | 3/2/1995 |
| 17-31-229-041-0000 17-31-213-014-0000 16-36-203-017-0000 16-24-315-014-0000 19-22-108-012-0000 19-22-108-043-0000 19-22-108-0000 19-22-108-0000 19-22-108-0000 19-22-108-010-0000 19-22-108-011-0000 19-22-108-011-0000 19-22-108-011-0000 19-22-108-011-0000 19-22-108-011-0000 19-21-108-011-0000 19-17-100-026-0000 19-17-100-026-0000 19-17-308-041-0000 19-17-308-041-0000 19-17-308-041-0000 19-17-308-041-0000 19-11-117-047-0000 | 1644 W 35TH ST 3154 S ROBINSON ST 2438 W 34TH PL 2860 W CERMAK RD 6429 S CICERO AVE 6419 S CICERO AVE 6419 S CICERO AVE 6419 S CICERO AVE 6417 S CICERO AVE 6417 S CICERO AVE 6418 S CICERO AVE 6418 S CICERO AVE 6418 S CICERO AVE 6418 S CICERO AVE 6438 S CICERO AVE 6438 S CICERO AVE 5616 W 63RD PL 6427 S CICERO AVE 5624 W 63RD PL 6428 S CICERO AVE 5601 S CICERO AVE 5601 S CICERO AVE 5601 S CICERO AVE 5601 S CICERO AVE 5602 W 63RD PL 6422 S CICERO AVE 5602 W 63RD PL 6122 W 60TH ST 4259 W 55TH ST 3717 W 49TH ST | Owned by City | RS-3 POS-2 RS-3 B3-2 B1-1 B1-1 B1-1 B1-1 B1-1 B1-1 B1-1 B1 | 12 MCKINLEY PARK 12 MCKINLEY PARK 12 MCKINLEY PARK 12 SOUTH LAWNDALE 13 CLEARING 13 WEST ELSDON 14 ARCHER HEIGHTS | Verified Unverified Partially Verified Unverified Verified Verified Verified Verified Verified Verified Verified Verified Verified Unverified Verified Unverified Verified Verified Verified Verified Verified Verified Verified Verified | 3/2/1995 |
| 17-31-229-041-0000 17-31-213-014-0000 16-36-203-017-0000 16-24-315-014-0000 19-22-108-042-0000 19-22-108-043-0000 19-22-108-043-0000 19-22-108-007-0000 19-22-108-007-0000 19-22-108-010-0000 19-22-108-010-0000 19-22-108-010-0000 19-22-108-010-0000 19-22-108-010-0000 19-20-203-030-0000 19-20-203-030-0000 19-15-109-044-0000 19-17-100-026-0000 19-17-308-041-0000 20-18-207-002-00000 19-11-117-047-00000 16-14-1106-001-00000 | 1644 W 35TH ST 1154 S ROBINSON ST 2438 W 34TH PL 2860 W CERMAK RD 6429 S CICERO AVE 6411 S CICERO AVE 6411 S CICERO AVE 6419 S CICERO AVE 6417 S CICERO AVE 6417 S CICERO AVE 6413 S CENTRAL AVE 6425 S CICERO AVE 6433 S CICERO AVE 6433 S CICERO AVE 5616 W 63RD PL 6427 S CICERO AVE 5624 W 63RD PL 6423 S CICERO AVE 5633 S NARRAGANSETT AVE 5620 W 63RD PL 6122 W 60TH ST 4259 W 55TH ST 3717 W 49TH ST 3953 S PULASKI RD | Owned by City | RS-3 POS-2 RS-3 B3-2 B1-1 B1-1 B1-1 B1-1 B1-1 B1-1 B1-1 B1 | 12 MCKINLEY PARK 12 MCKINLEY PARK 12 MCKINLEY PARK 12 SOUTH LAWNDALE 13 CLEARING 14 CLEARING 15 CLEARING 16 CLEARING 17 CLEARING 18 CLEARING 19 CLEARING 19 CLEARING 19 CLEARING 10 CLEARING 11 CLEARING 11 CLEARING 12 CLEARING 13 CLEARING 14 ARCHER HEIGHTS 14 ARCHER HEIGHTS | Verified Unverified Verified Unverified | 3/2/1995 |
| 17-31-229-041-0000 17-31-213-014-0000 16-36-203-017-0000 16-24-315-014-0000 19-22-108-012-0000 19-22-108-012-0000 19-22-108-007-0000 19-22-108-007-0000 19-22-108-007-0000 19-22-108-010-0000 19-22-108-010-0000 19-22-108-010-0000 19-22-108-010-0000 19-22-108-010-0000 19-22-108-010-0000 19-12-109-04-0000 19-17-100-026-0000 19-17-308-041-0000 19-11-117-047-0000 19-11-117-047-0000 19-11-117-047-0000 19-11-117-047-0000 19-11-117-010-058-0000 19-11-117-047-0000 19-11-117-047-0000 19-11-117-010-058-0000 | 1644 W 35TH ST 3154 S ROBINSON ST 2438 W 34TH PL 2860 W CERMAK RD 6429 S CICERO AVE 6411 S CICERO AVE 6415 S CICERO AVE 6415 S CICERO AVE 6425 S CICERO AVE 6433 S CICERO AVE 6433 S CICERO AVE 5633 S CICERO AVE 5624 W 63RD PL 6427 S CICERO AVE 5624 W 63RD PL 6423 S CICERO AVE 5620 W 63RD PL 6423 S CICERO AVE 5620 W 63RD PL 6423 S CICERO AVE 5610 W 63RD PL 6423 S CICERO AVE 5533 S NARRAGANSETT AVE 5620 W 63RD PL 6122 W 60TH ST 4259 W 55TH ST 3717 W 49TH ST 3953 S PULASKI RD 4712 S KEDZIE AVE | Owned by City | RS-3 POS-2 RS-3 B3-2 B1-1 B1-1 B1-1 B1-1 B1-1 B1-1 B1-1 B1 | 12 MCKINLEY PARK 12 MCKINLEY PARK 12 MCKINLEY PARK 12 SOUTH LAWNDALE 13 CLEARING 13 GARFIELD RIDGE 13 CLEARING 13 GARFIELD RIDGE 13 CLEARING 13 CLEARING 13 CLEARING 14 RACHER HEIGHTS 14 ARCHER HEIGHTS 14 BRIGHTON PARK | Verified Unverified Partially Verified Unverified Verified Verified Verified Verified Verified Verified Verified Verified Unverified Verified Unverified Unverified Unverified Unverified | 3/2/1995 |
| 17-31-229-041-0000 17-31-213-014-0000 16-36-203-017-0000 16-24-315-014-0000 19-22-108-042-0000 19-22-108-043-0000 19-22-108-043-0000 19-22-108-07-0000 19-22-108-07-0000 19-22-108-011-0000 19-22-108-011-0000 19-22-108-011-0000 19-22-108-011-0000 19-22-108-019-0000 19-15-109-044-0000 19-15-109-044-0000 19-17-100-026-0000 19-17-100-026-0000 19-17-100-026-0000 19-11-117-047-0000 19-11-117-047-0000 19-11-117-047-0000 19-11-117-047-0000 19-11-11-01-053-0000 19-11-215-002-0000 | 1644 W 35TH ST 3154 S ROBINSON ST 2438 W 34TH PL 2860 W CERMAK RD 6429 S CICERO AVE 6411 S CICERO AVE 6411 S CICERO AVE 6419 S CICERO AVE 6417 S CICERO AVE 6413 S CERTRAL AVE 6435 S CICERO AVE 6435 S CICERO AVE 6436 S CICERO AVE 6436 S CICERO AVE 5616 W 63RD PL 6427 S CICERO AVE 5624 W 63RD PL 6427 S CICERO AVE 5601 S CICERO AVE 5601 S CICERO AVE 5601 S CICERO AVE 5601 S CICERO AVE 5612 W 63RD PL 6423 S CICERO AVE 5624 W 63RD PL 6423 S CICERO AVE 5612 W 63RD PL 6423 S CICERO AVE 5613 S AVERAGANSETT AVE 5620 W 63RD PL 6122 W 60TH ST 4259 W 55TH ST 3171 W 49TH ST 3953 S PULASKI RD 4712 S KEDZIE AVE | Owned by City | RS-3 POS-2 RS-3 B3-2 B1-1 B1-1 B1-1 B1-1 B1-1 B1-1 B1-1 B1 | 12 MCKINLEY PARK 12 MCKINLEY PARK 12 MCKINLEY PARK 12 SOUTH LAWNDALE 13 CLEARING 14 GARFIELD RIDGE 15 GARFIELD RIDGE 16 GARFIELD RIDGE 17 CLEARING 18 CLEARING 19 CLEARING 19 CLEARING 10 CLEARING 10 CLEARING 11 WEST ELSDON 14 ARCHER HEIGHTS 14 ARCHER HEIGHTS 14 BRIGHTON PARK 14 GAGE PARK | Verified Unverified Partially Verified Unverified Verified Verified Verified Verified Verified Verified Verified Verified Verified Unverified | 3/2/1995 |
| 17-31-229-041-0000 17-31-213-014-0000 16-36-203-017-0000 16-24-315-014-0000 19-22-108-012-0000 19-22-108-043-0000 19-22-108-043-0000 19-22-108-007-0000 19-22-108-007-0000 19-22-108-010-0000 19-22-108-010-0000 19-22-108-011-0000 19-22-108-011-0000 19-22-108-011-0000 19-22-108-011-0000 19-22-108-011-0000 19-12-108-011-0000 19-17-100-026-0000 19-17-308-041-0000 19-17-308-041-0000 19-11-101-07-07-00000 19-11-11-010-05-00000 19-11-11-010-05-00000 19-11-11-010-05-00000 19-11-11-010-05-00000 19-11-11-010-05-00000 19-11-11-010-05-00000 19-11-211-05-000000 19-11-211-05-0000000 19-11-211-05-000000 19-11-211-010-0000001 | 1644 W 35TH ST 1154 S ROBINSON ST 2438 W 34TH PL 2860 W CERMAK RD 6429 S CICERO AVE 6411 S CICERO AVE 6411 S CICERO AVE 6419 S CICERO AVE 6417 S CICERO AVE 6417 S CICERO AVE 6413 S CERTRAL AVE 6425 S CICERO AVE 6433 S CICERO AVE 6433 S CICERO AVE 5638 D PL 6427 S CICERO AVE 5624 W 63RD PL 6425 S CICERO AVE 5601 S CICERO AVE 5612 W 63RD PL 6122 W 60TH ST 4259 W 55TH ST 31717 W 49TH ST 3953 S PULASKI RD 4712 S KEDZIE AVE 4915 S CAMPBELL AVE 4910 S WESTERN AVE | Owned by City | RS-3 POS-2 RS-3 B3-2 B1-1 B1-1 B1-1 B1-1 B1-1 B1-1 B1-1 B1 | 12 MCKINLEY PARK 12 MCKINLEY PARK 12 MCKINLEY PARK 12 SOUTH LAWNDALE 13 CLEARING 14 GARFIELD RIDGE 15 GARFIELD RIDGE 16 CLEARING 17 CLEARING 18 CLEARING 19 CLEARING 19 CLEARING 11 CLEARING 11 CLEARING 11 CLEARING 12 CLEARING 13 CLEARING 14 RECHER HEIGHTS 14 ARCHER HEIGHTS 14 BRIGHTON PARK 14 GAGE PARK 14 GAGE PARK | Verified Unverified Verified Unverified | 3/2/1995 |
| 17-31-229-041-0000 17-31-213-014-0000 18-34-315-014-0000 18-24-315-014-0000 19-22-108-012-0000 19-22-108-03-0000 19-22-108-0000 19-22-108-0000 19-22-108-0000 19-22-108-010-0000 19-22-108-013-0000 19-22-108-013-0000 19-22-108-013-0000 19-22-108-013-0000 19-22-108-013-0000 19-22-108-013-0000 19-12-108-013-0000 19-17-100-026-0000 19-17-100-026-0000 19-17-100-026-0000 19-11-117-047-0000 19-11-117-047-0000 16-14-106-001-0000 19-11-215-002-0000 19-11-216-018-0000 19-11-216-018-0000 19-11-216-018-0000 | 1644 W 35TH ST 3154 S ROBINSON ST 2438 W 34TH PL 2860 W CERMAK RD 6429 S CICERO AVE 6411 S CICERO AVE 6411 S CICERO AVE 6411 S CICERO AVE 6417 S CICERO AVE 6417 S CICERO AVE 6418 C SCHRO AVE 6425 S CICERO AVE 6425 S CICERO AVE 6433 S CICERO AVE 6433 S CICERO AVE 6433 S CICERO AVE 5616 W 63RD PL 6427 S CICERO AVE 5624 W 63RD PL 6423 S CICERO AVE 5624 W 63RD PL 6520 W 63RD PL 6122 W 60TH ST 4259 W 55TH ST 3717 W 49TH ST 3953 S PULASKI RD 4712 S KEDZIE AVE 4917 S CAMPBELL AVE 4917 S CAMPBELL AVE 4910 S WESTERN AVE | Owned by City | RS-3 POS-2 RS-3 B3-2 B1-1 B1-1 B1-1 B1-1 B1-1 B1-1 B1-1 B1 | 12 MCKINLEY PARK 12 MCKINLEY PARK 12 MCKINLEY PARK 12 SOUTH LAWNDALE 13 CLEARING 14 GARFIELD RIDGE 15 CLEARING 16 CLEARING 17 CLEARING 18 CLEARING 19 CREARING 19 CREARING 19 CREARING 10 CLEARING 10 CLEARING 11 CLEARING 12 CLEARING 13 CLEARING 14 GACEPARK 14 GAGE PARK 15 GAGE PARK 16 GAGE PARK 16 GAGE PARK 16 GAGE PARK | Verified Unverified Partially Verified Unverified Verified Verified Verified Verified Verified Verified Verified Verified Unverified | 3/2/1995 |
| 17-31-229-041-0000 17-31-213-014-0000 16-36-203-017-0000 16-24-315-014-0000 19-22-108-043-0000 19-22-108-043-0000 19-22-108-043-0000 19-22-108-0000 19-22-108-0000 19-22-108-019-0000 19-22-108-019-0000 19-22-108-019-0000 19-22-108-019-0000 19-22-108-019-0000 19-22-108-019-0000 19-15-109-044-0000 19-17-100-026-0000 19-17-100-026-0000 19-17-308-041-0000 19-17-308-041-0000 19-11-117-047-0000 16-14-106-001-0000 19-11-215-002-0000 19-11-215-002-0000 19-12-216-018-0000 19-12-216-019-0000 19-12-215-019-0000 19-12-215-019-0000 19-12-215-019-0000 19-12-215-019-0000 | 1644 W 35TH ST 1154 S ROBINSON ST 2438 W 34TH PL 2860 W CERMAK RD 6429 S CICERO AVE 6411 S CICERO AVE 6411 S CICERO AVE 6411 S CICERO AVE 6411 S CICERO AVE 6413 S CICERO AVE 6413 S CICERO AVE 6435 S CICERO AVE 6435 S CICERO AVE 6436 S CICERO AVE 6436 S CICERO AVE 6437 S CICERO AVE 5616 W 63RD PL 6427 S CICERO AVE 5624 W 63RD PL 6422 S CICERO AVE 5601 S CICERO AVE 5601 S CICERO AVE 5601 S CICERO AVE 5601 S CICERO AVE 5612 W 63RD PL 6422 S CICERO AVE 5613 S ANRRAGANSETT AVE 5620 W 63RD PL 6122 W 60TH ST 4259 W 55TH ST 3717 W 49TH ST 3953 S PULASKI RD 4712 S KEDZIE AVE 4910 S WESTERN AVE 4910 S WESTERN AVE 4910 S WESTERN AVE 4910 S CAMPBELL AVE | Owned by City | RS-3 POS-2 RS-3 B3-2 B1-1 B1-1 B1-1 B1-1 B1-1 B1-1 B1-1 B1 | 12 MCKINLEY PARK 12 MCKINLEY PARK 12 MCKINLEY PARK 12 SOUTH LAWNDALE 13 CLEARING 14 CLEARING 15 CLEARING 16 CLEARING 17 CLEARING 18 CLEARING 19 CLEARING 19 CLEARING 19 CLEARING 10 CLEARING 10 CLEARING 10 CLEARING 11 CLEARING 12 CLEARING 13 CLEARING 14 ARCHER HEIGHTS 15 ARCHER HEIGHTS 16 ARCHER HEIGHTS 17 BRIGHTON PARK 18 GAGE PARK | Verified Unverified Partially Verified Unverified Verified Verified Verified Verified Verified Verified Verified Verified Unverified Verified Unverified | 3/2/1995 |
| 17-31-229-041-0000 17-31-213-014-0000 16-36-203-017-0000 16-24-315-014-0000 19-22-108-043-0000 19-22-108-043-0000 19-22-108-009-0000 19-22-108-009-0000 19-22-108-009-0000 19-22-108-019-0000 19-22-108-019-0000 19-22-108-019-0000 19-22-108-019-0000 19-22-108-019-0000 19-22-108-019-0000 19-22-108-019-0000 19-12-108-019-0000 19-17-100-026-0000 19-17-308-041-0000 19-17-308-041-0000 19-11-117-047-0000 19-11-117-047-0000 19-11-215-001-0000 19-11-215-001-0000 19-12-216-018-0000 19-12-216-019-0000 19-12-216-019-0000 19-12-215-001-00000 19-11-215-001-00000 19-11-215-001-00000 19-11-215-001-00000 19-11-215-001-00000 19-11-215-001-00000 19-11-215-001-00000 19-11-215-001-00000 | 1644 W 35TH ST 1154 S ROBINSON ST 2438 W 34TH PL 2860 W CERMAK RD 6429 S CICERO AVE 6411 S CICERO AVE 6411 S CICERO AVE 6411 S CICERO AVE 6417 S CICERO AVE 6417 S CICERO AVE 6413 S CICERO AVE 6413 S CICERO AVE 6433 S CICERO AVE 6433 S CICERO AVE 6433 S CICERO AVE 5616 W 63RD PL 6427 S CICERO AVE 5624 W 63RD PL 6423 S CICERO AVE 5633 S NARRAGANSETT AVE 5620 W 63RD PL 6122 W 60TH ST 4259 W 55TH ST 3171 W 49TH ST 3953 S PULASKI RD 4712 S KEDZIE AVE 4912 S WESTERN AVE 4912 S WESTERN AVE 4912 S WESTERN AVE 4915 S CAMPBELL AVE 5915 S CAMPBELL AVE 5915 CAMPBELL AVE 5929 S CICERO AVE | Owned by City | RS-3 POS-2 RS-3 B3-2 B1-1 B1-1 B1-1 B1-1 B1-1 B1-1 B1-1 B1 | 12 MCKINLEY PARK 12 MCKINLEY PARK 12 MCKINLEY PARK 12 SOUTH LAWNDALE 13 CLEARING 14 CLEARING 15 CLEARING 16 CLEARING 17 CLEARING 18 CLEARING 19 CLEARING 19 CLEARING 19 CLEARING 10 CLEARING 11 CLEARING 11 CLEARING 12 CLEARING 13 CLEARING 14 ARCHER HEIGHTS 14 BRIGHTON PARK 14 GAGE PARK 15 CLEARING 16 CLEARING 17 CLEARING 18 CLEAR | Verified Unverified Verified Unverified | 3/2/1995 |
| 17-31-229-041-0000 17-31-213-014-0000 18-34-315-014-0000 18-24-315-014-0000 19-22-108-012-0000 19-22-108-03-0000 19-22-108-0000 19-22-108-0000 19-22-108-0000 19-22-108-010-0000 19-22-108-013-0000 19-22-108-013-0000 19-22-108-013-0000 19-22-108-013-0000 19-22-108-013-0000 19-22-108-013-0000 19-12-108-013-0000 19-13-109-044-0000 19-13-109-044-0000 19-11-117-007-00000 19-11-117-007-00000 19-11-117-007-00000 19-11-216-018-0000 19-11-216-018-0000 19-11-216-018-0000 19-11-216-019-0000 19-11-216-019-0000 19-11-216-019-0000 19-11-216-019-0000 19-11-216-019-0000 19-11-215-001-00000 19-11-215-001-00000 19-11-215-001-00000 19-11-215-001-00000 19-11-100000 19-11-100000 19-11-1000000 19-11-1000000 19-11-1000000000 | 1644 W 35TH ST 3154 S ROBINSON ST 2438 W 34TH PL 2860 W CERMAK RD 6429 S CICERO AVE 6411 S CICERO AVE 6411 S CICERO AVE 6417 S CICERO AVE 6417 S CICERO AVE 6417 S CICERO AVE 6418 CENTRAL AVE 6425 S CICERO AVE 6425 S CICERO AVE 6433 S CICERO AVE 6433 S CICERO AVE 5616 W 63RD PL 6427 S CICERO AVE 5624 W 63RD PL 6423 S CICERO AVE 5601 S CICERO AVE 5601 S CICERO AVE 5610 S CICERO AVE 5611 S CICERO AVE 5612 W 60TH ST 4259 W 55TH ST 3717 W 49TH ST 3953 S PULASKI RD 4712 S KEDZIE AVE 4917 S CAMPBELL AVE 4910 S WESTERN AVE 4912 S VESTERN AVE 4915 S CAMPBELL AVE 5229 S CICERO AVE | Owned by City | RS-3 POS-2 RS-3 B3-2 B1-1 B1-1 B1-1 B1-1 B1-1 B1-1 B1-1 B1 | 12 MCKINLEY PARK 12 MCKINLEY PARK 12 MCKINLEY PARK 12 SOUTH LAWNDALE 13 CLEARING 14 GARFIELD RIDGE 15 CLEARING 16 CLEARING 17 CLEARING 18 CLEARING 19 CREARING 19 CREARING 19 CREARING 10 CLEARING 10 CLEARING 11 CLEARING 12 CLEARING 13 CLEARING 14 GACHER HEIGHTS 14 ARCHER HEIGHTS 15 ARCHER HEIGHTS 16 ARCHER HEIGHTS 17 ARCHER HEIGHTS 18 BRIGHTON PARK 18 GAGE PARK 19 GAGE PARK | Verified Unverified Verified Unverified | 3/2/1995 |
| 17-31-229-041-0000 17-31-213-014-0000 16-36-203-017-0000 16-24-315-014-0000 19-22-108-042-0000 19-22-108-043-0000 19-22-108-043-0000 19-22-108-043-0000 19-22-108-07-0000 19-22-108-011-0000 19-22-108-011-0000 19-22-108-011-0000 19-22-108-011-0000 19-22-108-019-0000 19-15-109-044-0000 19-15-109-044-0000 19-17-100-026-0000 19-17-100-026-0000 19-17-100-026-0000 19-11-117-047-0000 19-11-215-002-0000 19-11-215-002-0000 19-11-215-002-0000 19-11-215-002-0000 19-11-215-002-0000 19-11-216-019-0000 19-11-216-019-0000 19-11-216-019-0000 19-11-216-019-0000 19-11-216-019-0000 19-11-216-019-0000 19-11-216-019-0000 19-11-216-019-0000 19-11-210-0130-010000 19-11-101-030-0000 19-11-101-030-0000 19-11-101-030-0000 | 1644 W 35TH ST 1154 S ROBINSON ST 2438 W 34TH PL 2860 W CERMAK RD 6429 S CICERO AVE 6411 S CICERO AVE 6411 S CICERO AVE 6411 S CICERO AVE 6417 S CICERO AVE 6413 S CICERO AVE 6413 S CICERO AVE 6413 S CICERO AVE 6435 S CICERO AVE 6435 S CICERO AVE 6436 S CICERO AVE 5616 W 63RD PL 6427 S CICERO AVE 5624 W 63RD PL 6427 S CICERO AVE 5533 S NARRAGANSETT AVE 5601 S CICERO AVE 5531 S NARRAGANSETT AVE 5602 W 63RD PL 6122 W 60TH ST 4259 W 55TH ST 3717 W 49TH ST 3953 S PULASKI RD 4712 S KEDZIE AVE 4910 S WESTERN AVE 4910 S WESTERN AVE 4910 S WESTERN AVE 4911 S VESTERN AVE 4915 S CAMPBELL AVE 4915 S CAMPBELL AVE 4915 S CAMPBELL AVE 4915 S CICERO AVE 4844 S KEDZIE AVE 4844 S KEDZIE AVE | Owned by City | RS-3 POS-2 RS-3 B3-2 B1-1 B1-1 B1-1 B1-1 B1-1 B1-1 B1-1 B1 | 12 MCKINLEY PARK 12 MCKINLEY PARK 12 MCKINLEY PARK 12 SOUTH LAWNDALE 13 CLEARING 14 CLEARING 15 CLEARING 16 CLEARING 17 CLEARING 18 CLEARING 19 CLEARING 19 CLEARING 19 CLEARING 10 CLEARING 10 CLEARING 10 CLEARING 11 CLEARING 12 CLEARING 13 CLEARING 14 ARCHER HEIGHTS 15 ARCHER HEIGHTS 16 ARCHER HEIGHTS 17 BRIGHTON PARK 18 GAGE PARK 19 GAGE PARK 19 GAGE PARK 19 GAGE PARK 19 GARFIELD RIDGE 19 BRIGHTON PARK 10 GARFIELD RIDGE 19 BRIGHTON PARK 10 GARFIELD RIDGE 10 BRIGHTON PARK 10 GARFIELD RIDGE 10 BRIGHTON PARK 11 GARFIELD RIDGE 11 BRIGHTON PARK 11 GARFIELD RIDGE | Verified Unverified Partially Verified Unverified Verified Verified Verified Verified Verified Verified Verified Verified Unverified | 3/2/1995 |
| 17-31-229-041-0000 17-31-213-014-0000 16-36-203-017-0000 16-24-315-014-0000 19-22-108-042-0000 19-22-108-043-0000 19-22-108-043-0000 19-22-108-007-0000 19-22-108-007-0000 19-22-108-019-0000 19-22-108-019-0000 19-22-108-019-0000 19-22-108-019-0000 19-22-108-019-0000 19-22-108-019-0000 19-22-108-019-0000 19-12-108-019-0000 19-17-100-026-0000 19-17-308-041-0000 19-17-308-041-0000 19-11-201-053-0000 19-11-211-001-0000 19-11-211-010-0000 19-11-216-019-0000 19-11-216-019-0000 19-11-216-019-0000 19-11-216-019-0000 19-11-216-019-0000 19-11-216-019-0000 19-11-216-019-0000 19-11-216-019-0000 19-11-216-019-0000 19-11-216-019-0000 19-11-216-018-0000 19-11-216-018-0000 19-11-216-018-0000 19-11-216-018-0000 19-11-216-018-0000 19-11-216-018-0000 19-11-215-003-0000 | 1644 W 35TH ST 1154 S ROBINSON ST 2438 W 34TH PL 2860 W CERMAK RD 6429 S CICERO AVE 6411 S CICERO AVE 6411 S CICERO AVE 6411 S CICERO AVE 6417 S CICERO AVE 6417 S CICERO AVE 6413 S CICERO AVE 6413 S CICERO AVE 6433 S CICERO AVE 6433 S CICERO AVE 6435 S CICERO AVE 5616 W 63RD PL 6427 S CICERO AVE 5616 W 63RD PL 6427 S CICERO AVE 5620 W 63RD PL 6122 W 60TH ST 4259 W 55TH ST 3717 W 49TH ST 3953 S PULASKI RD 4712 S KEDZIE AVE 4912 S WESTERN AVE 4912 S WESTERN AVE 4912 S WESTERN AVE 4912 S WESTERN AVE 4912 S CICERO AVE 5229 S CICERO AVE 4844 S KEDZIE AVE 4844 S KEDZIE AVE 4844 S KEDZIE AVE 4845 S CAMPBELL AVE | Owned by City | RS-3 POS-2 RS-3 B3-2 B1-1 B1-1 B1-1 B1-1 B1-1 B1-1 B1-1 B1 | 12 MCKINLEY PARK 12 MCKINLEY PARK 12 MCKINLEY PARK 12 SOUTH LAWNDALE 13 CLEARING 14 CLEARING 15 CLEARING 16 CLEARING 17 CLEARING 18 CLEARING 19 CLEARING 19 CLEARING 19 CLEARING 10 CLEARING 10 CLEARING 11 CLEARING 11 CLEARING 12 CLEARING 13 CLEARING 14 ARCHER HEIGHTS 14 ARCHER HEIGHTS 14 BRIGHTON PARK 14 GAGE PARK 14 GAGE PARK 14 GAGE PARK 14 GAGF PARK 14 GAGF PARK 14 GARFIELD RIDGE 14 BRIGHTON PARK 14 GAGF PARK 15 CAGF PARK 16 CAGF PARK 17 CAGF PARK 18 CAGF PARK 18 CAGF PARK 18 CAGF PARK 19 CAGF PARK | Verified Unverified Verified Unverified | 3/2/1995 |
| 17-31-229-041-0000 17-31-213-014-0000 18-36-203-017-0000 16-24-315-014-0000 19-22-108-012-0000 19-22-108-013-0000 19-22-108-0000 19-22-108-0000 19-22-108-0000 19-22-108-0000 19-22-108-013-0000 19-22-108-013-0000 19-22-108-013-0000 19-22-108-013-0000 19-22-108-013-0000 19-22-108-013-0000 19-13-109-044-0000 19-13-109-044-0000 19-17-100-026-0000 19-17-100-026-0000 19-17-100-0000 19-11-215-013-0000 19-11-215-013-0000 19-11-215-013-0000 19-11-215-013-0000 19-11-215-013-0000 19-11-215-013-0000 19-11-215-013-0000 19-11-215-013-0000 19-11-215-013-0000 19-11-215-013-0000 19-11-215-013-0000 19-11-215-013-0000 19-11-215-013-0000 19-11-215-013-0000 19-11-215-013-0000 19-11-215-013-0000 19-11-215-013-0000 | 1644 W 35TH ST 1154 S ROBINSON ST 2438 W 34TH PL 2860 W CERMAK RD 6429 S CICERO AVE 6411 S CICERO AVE 6411 S CICERO AVE 6411 S CICERO AVE 6417 S CICERO AVE 6417 S CICERO AVE 6418 S CICERO AVE 6418 S CICERO AVE 6425 S CICERO AVE 6438 S CICERO AVE 65616 W 63RD PL 6427 S CICERO AVE 56016 W 63RD PL 6423 S CICERO AVE 5601 S CICERO AVE 5601 S CICERO AVE 5601 S CICERO AVE 5611 S CICERO AVE 5612 W 60TH ST 4259 W 55TH ST 3717 W 49TH ST 3953 S PULASKI RD 4712 S KEDZIE AVE 4910 S WESTERN AVE 4911 S CAMPBELL AVE 4912 S WESTERN AVE 4915 S CAMPBELL AVE 4915 S CICERO AVE 4844 S KEDZIE AVE 4848 S KEDZIE AVE 4869 W 45TH ST 4919 S CAMPBELL AVE | Owned by City | RS-3 POS-2 RS-3 B3-2 B1-1 B1-1 B1-1 B1-1 B1-1 B1-1 B1-1 B1 | 12 MCKINLEY PARK 12 MCKINLEY PARK 12 MCKINLEY PARK 12 SOUTH LAWNDALE 13 CLEARING 14 CLEARING 15 CLEARING 16 CLEARING 17 CLEARING 18 CLEARING 19 CLEARING 19 CLEARING 19 CLEARING 10 CLEARING 10 CLEARING 10 CLEARING 11 CLEARING 12 CLEARING 13 CLEARING 14 CLEARING 15 CLEARING 16 CLEARING 17 CLEARING 18 CLEARING 18 CLEARING 19 CLEARING 19 CLEARING 10 CLEARING 10 CLEARING 10 CLEARING 11 CLEARING 11 CLEARING 12 CLEARING 13 CLEARING 14 GACE PARK 14 GAGE PARK 15 GAGE PARK 16 GAGE PARK 16 GAGE PARK 17 GAGE PARK 18 GAGE PARK 18 GAGE PARK 19 GAGE PARK 19 GAGE PARK 19 GAGE PARK 19 GAGE PARK 10 GAGE PARK 10 GAGE PARK 11 GAGE PARK 12 GAGE PARK 13 GAGE PARK 14 GAGE PARK 15 GAGE PARK 16 GAGE PARK 17 GAGE PARK 18 GAGE PARK 19 GAGE PARK | Verified Unverified Partially Verified Verified Verified Verified Verified Verified Verified Verified Verified Unverified | 3/2/1995 |
| 17-31-229-041-0000 17-31-213-014-0000 16-36-203-017-0000 16-24-315-014-0000 19-22-108-042-0000 19-22-108-043-0000 19-22-108-043-0000 19-22-108-047-0000 19-22-108-07-0000 19-22-108-011-0000 19-22-108-011-0000 19-22-108-011-0000 19-22-108-011-0000 19-22-108-019-0000 19-15-109-044-0000 19-15-109-044-0000 19-17-100-026-0000 19-17-100-026-0000 19-17-100-026-0000 19-11-117-047-0000 19-11-215-002-0000 19-11-117-047-0000 19-11-215-002-0000 19-11-215-002-0000 19-11-215-002-0000 19-11-216-019-0000 19-11-216-019-0000 19-11-216-019-0000 19-11-216-019-0000 19-11-216-019-0000 19-11-216-019-0000 19-11-216-019-0000 19-11-216-019-0000 19-11-216-019-0000 19-11-216-019-0000 19-11-216-019-0000 19-11-216-019-0000 19-11-216-019-0000 19-11-216-019-0000 19-11-215-019-0000 19-11-215-019-0000 19-11-215-019-0000 19-11-215-019-0000 19-11-215-019-0000 | 1644 W 35TH ST 1154 S ROBINSON ST 2438 W 34TH PL 2860 W CERMAK RD 6429 S CICERO AVE 6411 S CICERO AVE 6411 S CICERO AVE 6411 S CICERO AVE 6411 S CENTRAL AVE 6425 S CICERO AVE 6435 S CICERO AVE 6435 S CICERO AVE 6435 S CICERO AVE 6436 S CICERO AVE 6436 S CICERO AVE 6437 S CICERO AVE 5616 W 63RD PL 6427 S CICERO AVE 5624 W 63RD PL 6423 S CICERO AVE 5533 S NARRAGANSETT AVE 5602 W 63RD PL 6122 W 60TH ST 4259 W 55TH ST 3717 W 49TH ST 3953 S PULASKI RD 4712 S KEDZIE AVE 4910 S WESTERN AVE 4910 S WESTERN AVE 4910 S WESTERN AVE 4912 S WESTERN AVE 4912 S CAMPBELL AVE 4913 S CAMPBELL AVE 49403 W 45TH ST 4919 S CAMPBELL AVE 4920 S CAMPBELL AVE 4930 S CAMPBELL AVE 4940 S CAMPBELL AVE 4920 S ARTHSTAIN AVE 4916 S WESTERN AVE | Owned by City | RS-3 POS-2 RS-3 B3-2 B1-1 B1-1 B1-1 B1-1 B1-1 B1-1 B1-1 B1 | 12 MCKINLEY PARK 12 MCKINLEY PARK 12 MCKINLEY PARK 12 SOUTH LAWNDALE 13 CLEARING 14 CLEARING 15 CLEARING 16 CLEARING 17 CLEARING 18 CLEARING 19 CLEARING 19 CLEARING 19 CLEARING 10 CLEARING 10 CLEARING 10 CLEARING 11 CLEARING 12 CLEARING 13 CLEARING 14 ARCHER HEIGHTS 15 REGERMAN 16 GAGE PARK 16 GAGE PARK 16 GAGE PARK 17 GAGE PARK 18 GAGE PARK 19 GAGE PARK 19 GAGE PARK 19 GAGE PARK 10 GAGE PARK 10 GAGE PARK 11 GAGE PARK 11 GAGE PARK 11 GAGE PARK 12 GAGE PARK 13 GAGE PARK 14 GAGE PARK 15 GAGE PARK 16 GAGE PARK 16 GAGE PARK 17 GAGE PARK 18 GAGE PARK | Verified Unverified Partially Verified Unverified Verified Verified Verified Verified Verified Verified Verified Verified Verified Unverified | 3/2/1995 |
| 17-31-229-041-0000 17-31-213-014-0000 17-31-213-014-0000 16-34-315-014-0000 19-22-108-012-0000 19-22-108-012-0000 19-22-108-007-0000 19-22-108-007-0000 19-22-108-007-0000 19-22-108-010-0000 19-22-108-013-0000 19-22-108-013-0000 19-22-108-013-0000 19-22-108-013-0000 19-22-108-013-0000 19-22-108-011-0000 19-22-108-011-0000 19-17-100-026-0000 19-17-100-026-0000 19-17-100-026-0000 19-11-117-047-0000 19-11-215-010-0000 19-11-215-010-0000 19-11-215-010-0000 19-11-215-010-0000 19-11-215-010-0000 19-11-215-010-0000 19-11-215-010-0000 19-11-215-010-0000 19-11-215-010-0000 19-11-215-010-0000 19-11-215-010-0000 19-11-215-010-0000 19-11-215-010-0000 19-11-215-010-0000 19-11-215-010-0000 19-11-215-010-0000 19-11-215-010-0000 19-11-215-010-0000 19-11-215-010-0000 19-11-215-010-0000 19-11-215-010-0000 19-11-215-010-0000 19-11-215-010-0000 19-11-215-010-0000 | 1644 W 35TH ST 3154 S ROBINSON ST 2438 W 34TH PL 2860 W CERMAK RD 6429 S CICERO AVE 6411 S CICERO AVE 6411 S CICERO AVE 6411 S CICERO AVE 6411 S CICERO AVE 6415 S CICERO AVE 6415 S CICERO AVE 6415 S CICERO AVE 6425 S CICERO AVE 6425 S CICERO AVE 6433 S CICERO AVE 6433 S CICERO AVE 5616 W 63RD PL 6427 S CICERO AVE 5624 W 63RD PL 6423 S CICERO AVE 5524 W 63RD PL 6423 S CICERO AVE 5620 W 63RD PL 6122 W 60TH ST 4259 W 55TH ST 3717 W 49TH ST 3953 S PULASKI RD 4712 S KEDZIE AVE 4917 S CAMPBELL AVE 4915 S WESTERN AVE 4915 S WESTERN AVE 4915 S CAMPBELL AVE 4922 S ARTESIAN AVE 4924 S ANTESIAN AVE 4925 A STESIAN AVE 4925 A SCENO AVE 4947 S CAMPBELL AVE 4926 S W 55TH ST 371 W 45TH ST 371 S CAMPBELL AVE 4915 S CAMPBELL AVE 4915 S CAMPBELL AVE 4915 S CAMPBELL AVE 4925 S CAMPBELL AVE 4925 S ARTESIAN AVE 4926 S W SESTERN AVE 4848 S O S KEDZIE AVE | Owned by City | RS-3 POS-2 RS-3 B3-2 B1-1 B1-1 B1-1 B1-1 B1-1 B1-1 B1-1 B1 | 12 MCKINLEY PARK 12 MCKINLEY PARK 12 MCKINLEY PARK 12 SOUTH LAWNDALE 13 CLEARING 14 CLEARING 15 CLEARING 16 CLEARING 17 CLEARING 18 CLEARING 19 CLEARING 19 CLEARING 19 CLEARING 10 CLEARING 10 CLEARING 10 CLEARING 11 CLEARING 11 CLEARING 12 CLEARING 13 WEST ELSDON 14 ARCHER HEIGHTS 14 ARCHER HEIGHTS 14 BRIGHTON PARK 14 GAGE PARK 14 BBIGHTON PARK | Verified Unverified Verified Unverified Verified Unverified | 3/2/1995 |
| 17-31-229-041-0000 17-31-213-014-0000 18-36-203-017-0000 16-24-315-014-0000 19-22-108-012-0000 19-22-108-012-0000 19-22-108-0000 19-22-108-0000 19-22-108-0000 19-22-108-0000 19-22-108-013-0000 19-22-108-013-0000 19-22-108-013-0000 19-22-108-013-0000 19-22-108-013-0000 19-22-108-013-0000 19-22-108-013-0000 19-13-109-044-0000 19-13-109-044-0000 19-17-100-026-0000 19-17-100-026-0000 19-17-100-0000 19-11-117-047-0000 16-14-106-001-0000 19-11-215-013-0000 19-12-216-019-0000 19-12-216-019-0000 19-12-215-010000 19-12-215-010000 19-12-215-010000 19-12-215-010000 19-12-215-010000 19-12-215-010000 19-12-215-010000 19-12-215-010000 19-12-215-010000 19-12-215-010000 19-12-215-010000 19-12-215-010000 19-12-215-010000 19-12-215-010000 19-12-215-010000 19-12-215-010000 | 1644 W 35TH ST 1154 S ROBINSON ST 2438 W 34TH PL 2860 W CERMAK RD 6429 S CICERO AVE 6411 S CICERO AVE 6411 S CICERO AVE 6411 S CICERO AVE 6415 S CICERO AVE 6417 S CICERO AVE 6418 S CICERO AVE 6418 S CICERO AVE 6425 S CICERO AVE 6433 S CICERO AVE 6433 S CICERO AVE 6433 S CICERO AVE 5616 W 63RD PL 6427 S CICERO AVE 5601 S CICERO AVE 5601 S CICERO AVE 5601 S CICERO AVE 5601 S CICERO AVE 5614 W 63RD PL 612 W 60TH ST 4259 W 55TH ST 3717 W 49TH ST 3953 S PULASKI RD 4712 S KEDZIE AVE 4910 S WESTERN AVE 4910 S CICERO AVE 4911 S CAMPBELL AVE 4912 S WESTERN AVE 4915 S CAMPBELL AVE 4915 S CAMPBELL AVE 4919 S CICERO AVE 4844 S KEDZIE AVE 4919 S CAMPBELL AVE 4922 S ARTESIAN AVE 4916 S WESTERN AVE 4916 S WESTERN AVE 4916 S WESTERN AVE | Owned by City | RS-3 POS-2 RS-3 B3-2 B1-1 B1-1 B1-1 B1-1 B1-1 B1-1 B1-1 B1 | 12 MCKINLEY PARK 12 MCKINLEY PARK 12 MCKINLEY PARK 12 SOUTH LAWNDALE 13 CLEARING 14 CLEARING 15 CLEARING 16 CLEARING 17 CLEARING 18 CLEARING 19 CLEARING 19 CLEARING 19 CLEARING 19 CLEARING 10 CLEARING 10 CLEARING 10 CLEARING 11 CLEARING 12 CLEARING 13 CLEARING 14 ARCHER HEIGHTS 14 ARCHER HEIGHTS 15 REIGHTON PARK 16 GAGE PARK 16 GAGE PARK 17 GAGE PARK 18 GAGE PARK 18 GAGE PARK 19 GAGE PARK 19 GAGE PARK 10 GAGE PARK 11 GAGE PARK 11 GAGE PARK 12 GAGE PARK 13 GAGE PARK 14 GAGE PARK 14 GAGE PARK 15 GAGE PARK 16 GAGE PARK 17 GAGE PARK 18 BRIGHTON PARK | Verified Unverified Verified Unverified | 3/2/1995 |
| 17-31-229-041-0000 17-31-213-014-0000 16-36-203-017-0000 16-24-315-014-0000 19-22-108-042-0000 19-22-108-043-0000 19-22-108-043-0000 19-22-108-043-0000 19-22-108-005-0000 19-22-108-011-0000 19-22-108-011-0000 19-22-108-011-0000 19-22-108-011-0000 19-22-108-011-0000 19-22-108-019-0000 19-15-109-044-0000 19-17-100-026-0000 19-17-100-026-0000 19-17-100-026-0000 19-17-100-0000 19-11-101-0000 19-11-101-0000 19-11-101-0000 19-11-101-0000 19-11-11-01-053-0000 19-11-216-019-0000 19-11-216-019-0000 19-11-216-019-0000 19-11-216-019-0000 19-11-216-019-0000 19-11-216-019-0000 19-11-216-019-0000 19-11-216-019-0000 19-11-216-019-0000 19-11-216-019-0000 19-11-216-019-0000 19-11-216-019-0000 19-11-216-019-0000 19-11-216-019-0000 19-11-216-019-0000 19-11-216-019-0000 19-11-216-019-0000 19-11-216-019-0000 19-11-216-019-0000 19-11-216-019-0000 19-11-216-019-0000 19-11-216-019-0000 | 1644 W 35TH ST 1154 S ROBINSON ST 2438 W 34TH PL 2860 W CERMAK RD 6429 S CICERO AVE 6411 S CICERO AVE 6411 S CICERO AVE 6411 S CICERO AVE 6411 S CENTRAL AVE 6425 S CICERO AVE 6413 S CICERO AVE 6435 S CICERO AVE 6435 S CICERO AVE 6436 S CICERO AVE 6436 S CICERO AVE 6436 W 63RD PL 6427 S CICERO AVE 5616 W 63RD PL 6427 S CICERO AVE 5624 W 63RD PL 6423 S CICERO AVE 5633 S NARRAGANSETT AVE 5602 W 63RD PL 6122 W 60TH ST 4259 W 55TH ST 3717 W 49TH ST 3953 S PULASKI RD 4712 S KEDZIE AVE 4910 S WESTERN AVE 4910 S WESTERN AVE 4912 S WESTERN AVE 4912 S CICERO AVE 4844 S KEDZIE AVE 4922 S ARTESIAN AVE 4916 S WESTERN AVE 4918 S WESTERN AVE | Owned by City | RS-3 POS-2 RS-3 B3-2 B1-1 B1-1 B1-1 B1-1 B1-1 B1-1 B1-1 B1 | 12 MCKINLEY PARK 12 MCKINLEY PARK 12 MCKINLEY PARK 12 SOUTH LAWNDALE 13 CLEARING 14 CLEARING 15 CLEARING 16 CLEARING 17 CLEARING 18 CLEARING 19 CLEARING 19 CLEARING 19 CLEARING 10 CLEARING 10 CLEARING 10 CLEARING 11 CLEARING 12 CLEARING 13 CLEARING 14 ARCHER HEIGHTS 15 CLEARING 16 CLEARING 17 CLEARING 18 CLEARING 19 CLEARING 19 CLEARING 10 CLEARING 10 CLEARING 10 CLEARING 11 CLEARING 11 CLEARING 12 CLEARING 13 CLEARING 14 ARCHER HEIGHTS 15 CREATING 16 ARCHER HEIGHTS 16 AGGE PARK 17 CAGE PARK 18 CAGE PARK 19 CA | Verified Unverified Partially Verified Unverified Verified Verified Verified Verified Verified Verified Verified Verified Verified Unverified | 3/2/1995 |
| 17-31-229-041-0000 17-31-213-014-0000 17-31-213-014-0000 18-34-315-014-0000 19-22-108-012-0000 19-22-108-012-0000 19-22-108-007-0000 19-22-108-007-0000 19-22-108-007-0000 19-22-108-010-0000 19-22-108-013-0000 19-22-108-013-0000 19-22-108-013-0000 19-22-108-013-0000 19-22-108-013-0000 19-22-108-013-0000 19-13-109-044-0000 19-13-109-044-0000 19-11-117-047-0000 19-11-117-047-0000 19-11-215-002-0000 19-11-215-002-0000 19-12-215-001-0000 19-12-215-001-0000 19-12-215-001-0000 19-12-215-001-0000 19-12-215-001-0000 19-12-215-001-0000 19-12-215-001-0000 19-12-215-001-0000 19-12-215-001-0000 19-12-215-001-0000 19-12-215-001-0000 19-12-215-001-0000 19-12-215-001-0000 19-12-215-001-0000 19-12-215-001-0000 19-12-215-001-0000 19-12-215-001-0000 19-12-215-001-0000 19-12-215-001-0000 19-12-216-001-0000 19-12-216-001-0000 19-12-216-001-0000 19-12-216-001-0000 19-12-216-001-0000 19-12-216-001-0000 19-12-216-001-0000 19-12-216-001-0000 19-12-216-001-0000 19-12-216-001-0000 19-12-216-001-0000 19-12-216-001-0000 | 1644 W 35TH ST 3154 S ROBINSON ST 2438 W 34TH PL 2860 W CERMAK RD 6429 S CICERO AVE 6411 S CICERO AVE 6411 S CICERO AVE 6411 S CICERO AVE 6417 S CICERO AVE 6417 S CICERO AVE 6418 S CICERO AVE 6425 S CICERO AVE 6425 S CICERO AVE 6426 S CICERO AVE 6426 S CICERO AVE 6433 S CICERO AVE 6433 S CICERO AVE 65616 W 63RD PL 6427 S CICERO AVE 55610 W 63RD PL 6423 S CICERO AVE 55610 W 63RD PL 6423 S CICERO AVE 5561 S NARRAGANSETT AVE 5620 W 63RD PL 6122 W 60TH ST 3717 W 49TH ST 3973 S PULASKI RD 4712 S KEDZIE AVE 4917 S CAMPBELL AVE 4915 S CAMPBELL AVE 4915 S WESTERN AVE 4915 S WESTERN AVE 4918 S CAMPBELL AVE 4925 S ARTESIAN AVE 4919 S CAMPBELL AVE 4925 S ARTESIAN AVE 4919 S CAMPBELL AVE 4925 S ARTESIAN AVE 4918 S WESTERN AVE 4923 S ARTESIAN AVE | Owned by City | RS-3 POS-2 RS-3 B3-2 B1-1 B1-1 B1-1 B1-1 B1-1 B1-1 B1-1 B1 | 12 MCKINLEY PARK 12 MCKINLEY PARK 12 MCKINLEY PARK 12 SOUTH LAWNDALE 13 CLEARING 14 CLEARING 15 CLEARING 16 CLEARING 17 CLEARING 18 CLEARING 19 CLEARING 19 CLEARING 19 CLEARING 10 CLEARING 10 CLEARING 10 CLEARING 11 CLEARING 11 CLEARING 12 CLEARING 13 CLEARING 14 GACHER HEIGHTS 14 ARCHER HEIGHTS 15 ARCHER HEIGHTS 16 GAGE PARK 16 GAGE PARK 16 GAGE PARK 16 GAGE PARK 17 GAGE PARK 18 GAGE PARK 18 GAGE PARK 19 GAGE PARK 19 GAGE PARK 19 GAGE PARK 10 GAGE PARK 11 GAGE PARK 12 GAGE PARK 13 GAGE PARK 14 GAGE PARK 14 GAGE PARK 15 GAGE PARK 16 GAGE PARK 17 GAGE PARK 18 GAGE PARK 18 GAGE PARK 19 GAGE P | Verified Unverified Verified Unverified | 3/2/1995 |
| 17-31-229-041-0000 17-31-213-014-0000 18-36-203-017-0000 16-34-315-014-0000 19-22-108-012-0000 19-22-108-013-0000 19-22-108-0000 19-22-108-0000 19-22-108-0000 19-22-108-0000 19-22-108-013-0000 19-22-108-013-0000 19-22-108-013-0000 19-22-108-013-0000 19-22-108-013-0000 19-22-108-013-0000 19-22-108-013-0000 19-13-109-044-0000 19-13-109-044-0000 19-17-100-026-0000 19-17-100-026-0000 19-11-117-047-0000 16-14-106-001-0000 19-11-215-013-0000 19-12-215-010-0000 19-12-215-010-0000 19-12-215-010-0000 19-12-215-010-0000 19-12-215-010-0000 19-12-215-010-0000 19-12-215-010-0000 19-12-215-010-0000 19-12-215-010-0000 19-12-215-010-0000 19-12-215-010-0000 19-12-215-010-0000 19-12-215-010-0000 19-12-215-010-0000 19-12-215-010-0000 19-12-215-010-0000 19-12-215-010-0000 19-12-215-010-0000 19-12-215-010-0000 19-12-215-010-0000 19-12-215-010-0000 19-12-215-010-0000 19-12-215-010-0000 19-12-215-010-0000 | 1644 W 35TH ST 1154 S ROBINSON ST 2438 W 34TH PL 2860 W CERMAK RD 6429 S CICERO AVE 6411 S CICERO AVE 6412 S CICERO AVE 6432 S CICERO AVE 6433 S CICERO AVE 6433 S CICERO AVE 6433 S CICERO AVE 6501 W 63RD PL 6427 S CICERO AVE 5601 S CICERO AVE 5602 W 63RD PL 6122 W 60TH ST 4259 W 55TH ST 3717 W 49TH ST 3953 S PULASKI RD 4712 S KEDZIE AVE 4910 S WESTERN AVE 4910 S WESTERN AVE 4912 S WESTERN AVE 4915 S CAMPBELL AVE 4918 S CAMPBELL AVE 4925 ARTESIAN AVE 4919 S CAMPBELL AVE 4961 S CAMPBELL AVE 4961 S WESTERN AVE 4918 S WESTERN AVE | Owned by City | RS-3 POS-2 RS-3 B3-2 B1-1 B1-1 B1-1 B1-1 B1-1 B1-1 B1-1 B1 | 12 MCKINLEY PARK 12 MCKINLEY PARK 12 MCKINLEY PARK 12 SOUTH LAWNDALE 13 CLEARING 14 CLEARING 15 CLEARING 16 CLEARING 17 CLEARING 18 CLEARING 19 CLEARING 19 CLEARING 19 CLEARING 10 CLEARING 10 CLEARING 10 CLEARING 11 CLEARING 12 CLEARING 13 CLEARING 14 GAGEP LEDON 14 ARCHER HEIGHTS 16 ARCHER HEIGHTS 16 ARCHER HEIGHTS 17 BRIGHTON PARK 18 GAGE PARK 19 GAGE PARK 19 GAGE PARK 10 GAGE PARK 11 GAGE PARK 11 GAGE PARK 12 GAGE PARK 13 GAGE PARK 14 GAGE PARK 14 GAGE PARK 15 GAGE PARK 16 GAGE PARK 17 GAGE PARK 18 GAGE PARK | Verified Unverified Partially Verified Verified Verified Verified Verified Verified Verified Verified Verified Unverified | 3/2/1995 |
| 17-31-229-041-0000 17-31-213-014-0000 16-36-203-017-0000 16-24-315-014-0000 19-22-108-042-0000 19-22-108-043-0000 19-22-108-043-0000 19-22-108-043-0000 19-22-108-043-0000 19-22-108-013-0000 19-22-108-013-0000 19-22-108-013-0000 19-22-108-013-0000 19-22-108-013-0000 19-22-108-013-0000 19-13-109-044-0000 19-13-109-044-0000 19-17-308-041-0000 19-17-308-041-0000 19-11-117-047-0000 19-11-117-047-0000 19-11-215-002-0000 19-11-215-002-0000 19-11-215-002-0000 19-11-215-003-0000 19-11-215-003-0000 19-11-215-003-0000 19-11-215-003-0000 19-11-215-003-0000 19-11-215-003-0000 19-11-215-003-0000 19-11-215-003-0000 19-11-215-003-0000 19-11-215-003-0000 19-11-215-003-0000 19-11-215-003-0000 19-11-215-003-0000 19-11-215-003-0000 19-11-215-003-0000 19-11-215-003-0000 19-11-215-003-0000 19-11-216-037-0000 19-11-216-037-0000 19-11-216-037-0000 19-11-216-037-0000 19-11-216-037-0000 19-11-204-028-0000 19-11-204-028-0000 | 1644 W 35TH ST 1154 S ROBINSON ST 2438 W 34TH PL 2860 W CERMAK RD 6429 S CICERO AVE 6411 S CICERO AVE 6411 S CICERO AVE 6411 S CICERO AVE 6411 S CICERO AVE 6413 S CICERO AVE 6413 S CICERO AVE 6413 S CICERO AVE 6435 S CICERO AVE 6435 S CICERO AVE 6436 S CICERO AVE 6436 S CICERO AVE 5616 W 63RD PL 6427 S CICERO AVE 5624 W 63RD PL 6427 S CICERO AVE 5601 S CICERO AVE 5602 W 63RD PL 6122 W 60TH ST 4259 W 55TH ST 3717 W 49TH ST 3953 S PULASKI RD 4712 S KEDZIE AVE 4910 S WESTERN AVE 4910 S WESTERN AVE 4912 S WESTERN AVE 4912 S WESTERN AVE 4912 S CICERO AVE 4844 S KEDZIE AVE 4922 S ARTESIAN AVE 4916 S WESTERN AVE 4918 S WESTERN AVE 4923 S ARTESIAN AVE 4918 S WESTERN AVE 4918 S WESTERN AVE 4923 S ARTESIAN AVE 4923 S ARTESIAN AVE 5227 S CICERO AVE | Owned by City | RS-3 POS-2 RS-3 B3-2 B1-1 B1-1 B1-1 B1-1 B1-1 B1-1 B1-1 B1 | 12 MCKINLEY PARK 12 MCKINLEY PARK 12 MCKINLEY PARK 12 SOUTH LAWNDALE 13 CLEARING 14 CLEARING 15 CLEARING 16 CLEARING 17 CLEARING 18 CLEARING 19 CLEARING 19 CLEARING 19 CLEARING 10 CLEARING 10 CLEARING 10 CLEARING 10 CLEARING 11 CLEARING 12 CLEARING 13 CLEARING 14 ARCHER HEIGHTS 15 CLEARING 16 CLEARING 17 CLEARING 18 CLEARING 19 CLEARING 19 CLEARING 10 CLEARING 10 CLEARING 10 CLEARING 11 CLEARING 11 CLEARING 12 CLEARING 14 ARCHER HEIGHTS 15 CREARING 16 GAGE PARK 16 GAGE PARK 17 CAGE PARK 18 GAGE PARK 19 CAGE PAR | Verified Unverified Verified Unverified Verified Unverified | 3/2/1995 |
| 17-31-229-041-0000 17-31-213-014-0000 18-34-315-014-0000 18-24-315-014-0000 19-22-108-012-0000 19-22-108-03-0000 19-22-108-03-0000 19-22-108-007-0000 19-22-108-007-0000 19-22-108-013-0000 19-22-108-013-0000 19-22-108-013-0000 19-22-108-013-0000 19-22-108-013-0000 19-22-108-013-0000 19-22-108-013-0000 19-13-109-044-0000 19-13-109-044-0000 19-17-100-026-0000 19-17-100-026-0000 19-11-117-047-0000 16-14-106-001-0000 19-11-216-018-000 19-12-215-002-0000 19-12-215-002-0000 19-12-215-003-0000 19-12-215-003-0000 19-12-215-003-0000 19-12-215-003-0000 19-12-215-030-0000 19-12-215-030-0000 19-12-215-030-0000 19-12-215-030-0000 19-12-215-030-0000 19-12-215-030-0000 19-12-215-030-0000 19-12-215-030-0000 19-12-215-030-0000 19-12-216-031-0000 19-12-216-031-0000 19-12-216-031-0000 19-12-216-031-0000 19-12-216-031-0000 19-12-216-031-0000 19-11-204-0240-0000 19-11-204-028-0000 19-11-204-028-0000 19-11-204-028-0000 | 1644 W 35TH ST 3154 S ROBINSON ST 2438 W 34TH PL 2860 W CERMAK RD 6429 S CICERO AVE 6411 S CICERO AVE 6411 S CICERO AVE 6411 S CICERO AVE 6415 S CICERO AVE 6417 S CICERO AVE 6417 S CICERO AVE 6418 S CICERO AVE 6425 S CICERO AVE 6425 S CICERO AVE 6433 S CICERO AVE 6433 S CICERO AVE 65616 W 63RD PL 6427 S CICERO AVE 5601 S CICERO AVE 5602 W 63RD PL 6122 W 60TH ST 3717 W 49TH ST 3973 S PULASKI RD 4712 S KEDZIE AVE 4917 S CAMPBELL AVE 4917 S CAMPBELL AVE 4918 S CAMPBELL AVE 4918 S CAMPBELL AVE 4919 S CAMPBELL AVE 4919 S CAMPBELL AVE 4922 S ARTESIAN AVE 4919 S CAMPBELL AVE 4919 S CAMPBELL AVE 4922 S ARTESIAN AVE 4918 S W SSTERN AVE 4918 S S REDEILE AVE 4923 S ARTESIAN AVE 4923 S ARTESIAN AVE 4923 S CICERO AVE 5016 S CHRISTIANA AVE 5016 S CHRISTIANA AVE | Owned by City | RS-3 POS-2 RS-3 B3-2 B1-1 B1-1 B1-1 B1-1 B1-1 B1-1 B1-1 B1 | 12 MCKINLEY PARK 12 MCKINLEY PARK 12 MCKINLEY PARK 12 SOUTH LAWNDALE 13 CLEARING 14 CLEARING 15 CLEARING 16 CLEARING 17 CLEARING 18 CLEARING 19 CLEARING 19 CLEARING 19 CLEARING 10 CLEARING 10 CLEARING 10 CLEARING 11 CLEARING 11 CLEARING 11 CLEARING 12 CLEARING 13 CLEARING 14 ARCHER HEIGHTS 14 ARCHER HEIGHTS 14 ARCHER HEIGHTS 14 GAGE PARK 14 GAGE PA | Verified Unverified Verified Unverified | 3/2/1995 |
| 17-31-229-041-0000 17-31-213-014-0000 16-36-203-017-0000 16-24-315-014-0000 19-22-108-012-0000 19-22-108-012-0000 19-22-108-012-0000 19-22-108-0000 19-22-108-0000 19-22-108-0000 19-22-108-013-0000 19-22-108-013-0000 19-22-108-013-0000 19-22-108-013-0000 19-22-108-013-0000 19-22-108-013-0000 19-22-108-013-0000 19-13-109-044-0000 19-13-109-044-0000 19-17-100-026-0000 19-17-100-026-0000 19-11-17-000-0000 19-11-17-0000 16-14-106-001-0000 19-11-215-001-0000 19-12-215-001-0000 19-12-215-001-0000 19-12-215-001-0000 19-12-215-001-0000 19-12-215-001-0000 19-12-215-001-0000 19-12-215-001-0000 19-12-215-001-0000 19-12-215-001-0000 19-12-215-001-0000 19-12-215-001-0000 19-12-215-001-0000 19-12-215-001-0000 19-12-215-001-0000 19-12-216-021-0000 19-12-216-021-0000 19-12-216-021-0000 19-11-201-042-0000 19-11-201-0402-0000 19-11-204-028-0000 19-11-204-028-0000 19-12-208-00000 19-12-208-00000 19-12-208-00000 19-11-204-028-0000 19-12-208-00000 19-12-208-00000 19-12-208-00000 19-12-208-00000 19-12-208-00000 19-12-208-00000 | 1644 W 35TH ST 1154 S ROBINSON ST 2438 W 34TH PL 2860 W CERMAK RD 6429 S CICERO AVE 6411 S CICERO AVE 6411 S CICERO AVE 6411 S CICERO AVE 6411 S CICERO AVE 6415 S CICERO AVE 6415 S CICERO AVE 6415 S CICERO AVE 6425 S CICERO AVE 6433 S CICERO AVE 6433 S CICERO AVE 6433 S CICERO AVE 6433 S CICERO AVE 5616 W 63RD PL 6427 S CICERO AVE 5624 W 63RD PL 6427 S CICERO AVE 5621 S CICERO AVE 5621 S CICERO AVE 5615 S S NARRAGANSETT AVE 5620 W 63RD PL 6122 W 60TH ST 4259 W 55TH ST 3717 W 49TH ST 3953 S PULASKI RD 4712 S KEDZIE AVE 4910 S WESTERN AVE 4910 S WESTERN AVE 4915 S CAMPBELL AVE 4915 S CAMPBELL AVE 4915 S CAMPBELL AVE 4921 S WESTERN AVE 4963 W 45TH ST 4919 S CAMPBELL AVE 4963 W 45TH ST 4919 S CAMPBELL AVE 4918 S WESTERN AVE 4922 S ARTESIAN AVE 4918 S WESTERN AVE 4923 S ARTESIAN AVE 4918 S WESTERN AVE | Owned by City | RS-3 POS-2 RS-3 B3-2 B1-1 B1-1 B1-1 B1-1 B1-1 B1-1 B1-1 B1 | 12 MCKINLEY PARK 12 MCKINLEY PARK 12 MCKINLEY PARK 12 SOUTH LAWNDALE 13 CLEARING 14 CLEARING 15 CLEARING 16 CLEARING 17 CLEARING 18 CLEARING 19 CLEARING 19 CLEARING 19 CLEARING 10 CLEARING 10 CLEARING 10 CLEARING 11 CLEARING 11 CLEARING 12 CLEARING 13 CLEARING 14 ARCHER HEIGHTS 14 ARCHER HEIGHTS 14 ARCHER HEIGHTS 14 GAGE PARK 14 GAGE P | Verified Unverified Verified Unverified Verified Unverified | 3/2/1995 |
| 17-31-229-041-0000 17-31-213-014-0000 16-36-203-017-0000 16-24-315-014-0000 19-22-108-042-0000 19-22-108-043-0000 19-22-108-043-0000 19-22-108-043-0000 19-22-108-043-0000 19-22-108-013-0000 19-22-108-013-0000 19-22-108-013-0000 19-22-108-013-0000 19-22-108-013-0000 19-22-108-013-0000 19-13-109-044-0000 19-13-109-044-0000 19-17-100-026-0000 19-17-308-041-0000 19-17-308-041-0000 19-11-117-047-0000 19-11-215-002-0000 19-11-215-002-0000 19-11-215-002-0000 19-11-215-003-0000 19-11-215-003-0000 19-11-215-003-0000 19-11-215-003-0000 19-11-215-003-0000 19-11-215-003-0000 19-11-215-003-0000 19-11-215-003-0000 19-11-215-003-0000 19-11-215-003-0000 19-11-215-003-0000 19-11-215-003-0000 19-11-216-037-0000 19-11-216-037-0000 19-11-216-037-0000 19-11-216-037-0000 19-11-216-037-0000 19-11-216-037-0000 19-11-216-037-0000 19-11-216-037-0000 19-11-216-037-0000 19-11-208-038-0000 19-11-208-038-0000 19-11-208-038-0000 19-11-208-038-0000 19-11-208-038-0000 19-12-208-038-0000 19-12-208-038-0000 19-12-208-038-0000 19-12-208-038-0000 19-12-208-038-0000 19-12-208-038-0000 19-12-208-038-0000 19-12-208-038-0000 19-12-208-038-0000 19-12-208-038-0000 19-12-208-038-0000 | 1644 W 35TH ST 1154 S ROBINSON ST 2438 W 34TH PL 2860 W CERMAK RD 6429 S CICERO AVE 6411 S CICERO AVE 6411 S CICERO AVE 6411 S CICERO AVE 6411 S CICERO AVE 6413 S CICERO AVE 6413 S CICERO AVE 6413 S CICERO AVE 6435 S CICERO AVE 6435 S CICERO AVE 6436 S CICERO AVE 6436 S CICERO AVE 5616 W 63RD PL 6427 S CICERO AVE 5624 W 63RD PL 6427 S CICERO AVE 5633 S NARRAGANSETT AVE 5601 S CICERO AVE 5601 S CICERO AVE 5533 S NARRAGANSETT AVE 5602 W 63RD PL 6122 W 60TH ST 4259 W 55TH ST 3717 W 49TH ST 3953 S PULASKI RD 4712 S KEDZIE AVE 4910 S WESTERN AVE 4910 S WESTERN AVE 4912 S WESTERN AVE 4912 S WESTERN AVE 4912 S WESTERN AVE 4912 S CICERO AVE 4844 S KEDZIE AVE 4922 S ARTESIAN AVE 4922 S ARTESIAN AVE 4918 S WESTERN AVE 4918 S MESTERN AVE 4923 S ARTESIAN AVE 5227 S CICERO AVE 5238 S PRINGFIELD AVE 5316 S S PRINGFIELD AVE 5316 S S PRINGFIELD AVE 5316 S S PRINGFIELD AVE 5318 S PRINGFIELD AVE 5318 S PRINGFIELD AVE 5318 S PRINGFIELD AVE | Owned by City | RS-3 POS-2 RS-3 B3-2 B1-1 B1-1 B1-1 B1-1 B1-1 B1-1 B1-1 B1 | 12 MCKINLEY PARK 12 MCKINLEY PARK 12 MCKINLEY PARK 12 SOUTH LAWNDALE 13 CLEARING 14 CLEARING 15 CLEARING 16 CLEARING 17 CLEARING 18 CLEARING 19 CLEARING 19 CLEARING 19 CLEARING 10 CLEARING 10 CLEARING 10 CLEARING 11 CLEARING 11 CLEARING 12 CLEARING 13 CLEARING 14 ARCHER HEIGHTS 15 ARCHER HEIGHTS 16 ARCHER HEIGHTS 17 BRIGHTON PARK 18 GAGE PARK 19 GAGE PARK 19 GAGE PARK 19 GAGE PARK 10 GAGE PARK 10 GAGE PARK 11 GAGE PARK 11 GAGE PARK 12 GAGE PARK 13 GAGE PARK 14 GAGE PARK 15 GAGE PARK 16 GAGE PARK 17 GAGE PARK 18 GAGE PARK 19 GAGE PARK 19 GAGE PARK 19 GAGE PARK 19 GAGE PARK 10 GAGE PARK 10 GAGE PARK 11 GAGE PARK 12 GAGE PARK 13 GAGE PARK 14 GAGE PARK 14 GAGE PARK 15 GAGE PARK 16 GAGE PARK 17 GAGE PARK 18 GAGE PARK 19 GAGE PARK 19 GAGE PARK 19 GAGE PARK 10 GAGE PARK 10 GAGE PARK 10 GAGE PARK 11 GAGE PARK 12 GAGE PARK 13 GAGE PARK 14 GAGE PARK 14 GAGE PARK 15 GAGE PARK 16 GAGE PARK 17 GAGE PARK 18 GAGE PARK 19 GAGE PARK 19 GAGE PARK 19 GAGE PARK 10 GAGE PARK 10 GAGE PARK 10 GAGE PARK 11 GAGE PARK 11 GAGE PARK 12 GAGE PARK 13 GAGE PARK 14 GAGE PARK 15 GAGE PARK 16 GAGE PARK 17 GAGE PARK 18 GAGE PARK 18 GAGE PARK 19 GAGE PARK 19 GAGE PARK 19 GAGE PARK 10 GAGE PARK 11 GAGE PARK 11 GAGE PARK 11 GAGE PARK 12 GAGE PARK 14 GAGE PARK 15 GAGE PARK 16 GAGE PARK 17 GAGE PARK 18 GAGE PARK 18 GAGE PARK 19 GAGE PARK 19 GAGE PARK 10 GAGE PARK 11 G | Verified Unverified Verified Unverified | 3/2/1995 |
| 17-31-229-041-0000 17-31-213-014-0000 17-31-213-014-0000 16-34-315-014-0000 19-22-108-012-0000 19-22-108-012-0000 19-22-108-0000 19-22-108-0000 19-22-108-0000 19-22-108-0000 19-22-108-013-0000 19-22-108-013-0000 19-22-108-013-0000 19-22-108-013-0000 19-22-108-013-0000 19-22-108-013-0000 19-22-108-013-0000 19-12-108-013-0000 19-17-100-026-0000 19-17-100-026-0000 19-17-100-026-0000 19-17-100-026-0000 19-11-117-047-0000 16-14-106-001-0000 19-11-216-018-0000 19-12-216-018-0000 19-12-216-019-0000 19-12-216-019-0000 19-12-216-019-0000 19-12-216-019-0000 19-12-216-019-0000 19-12-216-019-0000 19-12-216-019-0000 19-12-216-019-0000 19-12-216-019-0000 19-12-216-019-0000 19-12-216-019-0000 19-12-216-019-0000 19-12-216-019-0000 19-12-216-021-00000 19-12-216-021-00000 19-12-216-021-00000 19-12-216-021-00000 19-11-204-028-00000 19-11-204-028-00000 19-11-204-028-00000 19-11-204-028-00000 19-11-204-028-00000 19-11-204-028-00000 19-12-216-033-0400000 20-19-203-034-00000 20-19-203-034-00000 20-19-203-034-00000 20-19-203-034-00000 20-19-203-034-00000 | 1644 W 35TH ST 1154 S ROBINSON ST 2438 W 34TH PL 2860 W CERMAK RD 6429 S CICERO AVE 6411 S CICERO AVE 6411 S CICERO AVE 6411 S CICERO AVE 6417 S CICERO AVE 6417 S CICERO AVE 6418 S CICERO AVE 6418 S CICERO AVE 6425 S CICERO AVE 6425 S CICERO AVE 6433 S CICERO AVE 6433 S CICERO AVE 5616 W 63RD PL 6427 S CICERO AVE 5601 S CICERO AVE 5610 W 63RD PL 6122 W 60TH ST 4259 W 55TH ST 3717 W 49TH ST 3953 S PULASKI RD 4712 S KEDZIE AVE 4917 S CAMPBELL AVE 4915 S CAMPBELL AVE 4915 S CAMPBELL AVE 4915 S CAMPBELL AVE 4918 S CAMPBELL AVE 4922 S ARTESIAN AVE 4919 S CAMPBELL AVE 4922 S ARTESIAN AVE 4918 S WESTERN AVE 4918 S WESTERN AVE 4923 S ARTESIAN AVE 5016 S CHRISTIANA AVE 5016 S CHRISTIANA AVE 5034 S S WOOD ST 6436 S WOOD ST | Owned by City | RS-3 POS-2 RS-3 RS-3 RS-2 RS-1 RS-1 RS-1 RS-1 RS-1 RS-1 RS-1 RS-1 | 12 MCKINLEY PARK 12 MCKINLEY PARK 12 MCKINLEY PARK 12 MCKINLEY PARK 12 SOUTH LAWNDALE 13 CLEARING 14 CLEARING 15 CLEARING 16 CLEARING 17 CLEARING 18 CLEARING 19 CLEARING 19 CLEARING 19 CLEARING 10 CLEARING 10 CLEARING 10 CLEARING 11 CLEARING 11 CLEARING 12 CLEARING 13 CLEARING 14 ARCHER HEIGHTS 14 ARCHER HEIGHTS 14 ARCHER HEIGHTS 14 GAGE PARK 15 GAGE PARK 16 GAGE PARK 16 GAGE PARK 17 GAGE PARK 18 GAGE PARK 19 GAGE PARK 19 GAGE PARK 10 GAGE PARK 11 GAGE PARK 11 GAGE PARK 12 GAGE PARK 13 GAGE PARK 14 GAGE PARK 14 GAGE PARK 15 GAGE PARK 16 GAGE PARK 17 GAGE PARK 18 GAGE PARK 18 GAGE PARK 19 GAGE PARK 19 GAGE PARK 19 GAGE PARK 10 GAGE PARK 11 GAGE PARK 11 GAGE PARK 12 GAGE PARK 13 GAGE PARK 14 GAGE PARK 14 GAGE PARK 15 GAGE PARK 16 GAGE PARK 17 GAGE PARK 18 GAGE PARK 18 GAGE PARK 19 | Verified Unverified Verified Unverified | 3/2/1995 |
| 17-31-229-041-0000 17-31-213-014-0000 18-36-203-017-0000 16-34-315-014-0000 19-22-108-012-0000 19-22-108-013-0000 19-22-108-013-0000 19-22-108-0000 19-22-108-0000 19-22-108-013-0000 19-22-108-013-0000 19-22-108-013-0000 19-22-108-013-0000 19-22-108-013-0000 19-22-108-013-0000 19-22-108-013-0000 19-13-109-044-0000 19-13-109-044-0000 19-17-100-026-0000 19-17-100-026-0000 19-17-100-05-0000 19-11-17-000-0000 19-11-17-000-0000 19-11-117-047-0000 16-14-106-001-00000 19-11-215-001-00000 19-12-215-001-00000 19-12-215-001-00000 19-12-215-001-00000 19-12-215-001-00000 19-12-215-001-00000 19-12-215-001-00000 19-12-215-001-00000 19-12-215-001-00000 19-12-215-001-00000 19-12-215-001-00000 19-12-215-001-00000 19-12-215-001-00000 19-12-215-001-00000 19-12-215-001-00000 19-12-215-001-00000 19-11-201-04029-00000 19-11-201-04029-00000 19-11-208-028-00000 19-12-208-028-00000 20-19-203-034-00000 20-19-203-034-00000 20-19-203-034-00000 20-19-203-034-00000 20-19-201-037-00000 | 1644 W 35TH ST 1154 S ROBINSON ST 2438 W 34TH PL 2860 W CERMAK RD 6429 S CICERO AVE 6411 S CICERO AVE 6412 S CICERO AVE 6432 S CICERO AVE 6433 S CICERO AVE 6433 S CICERO AVE 6433 S CICERO AVE 6434 S CICERO AVE 65616 W 63RD PL 6427 S CICERO AVE 5601 S CICERO AVE 5602 W 63RD PL 6122 W 60TH ST 4259 W 55TH ST 3717 W 49TH ST 3953 S PULASKI RD 4712 S KEDZIE AVE 4910 S WESTERN AVE 4915 S CAMPBELL AVE 4915 S CAMPBELL AVE 4915 S CAMPBELL AVE 4921 S WESTERN AVE 4963 W 45TH ST 4919 S CAMPBELL AVE 4922 S ARTESIAN AVE 4961 S WESTERN AVE 4981 S WESTERN AVE 4981 S WESTERN AVE 4981 S WESTERN AVE 4993 S ARTESIAN AVE 4918 S WESTERN AVE 4923 A ARTESIAN AVE 5227 S CICERO AVE 5016 S CHRISTIANA AVE 5032 W 48TH ST 516 S SPRINGFIELD AVE 6340 S WOOD ST 6448 S WOOD ST 6448 S WOOD ST | Owned by City | RS-3 POS-2 RS-3 B3-2 B1-1 B1-1 B1-1 B1-1 B1-1 B1-1 B1-1 B1 | 12 MCKINLEY PARK 12 MCKINLEY PARK 12 MCKINLEY PARK 12 SOUTH LAWNDALE 13 CLEARING 14 CLEARING 15 CLEARING 16 CLEARING 17 CLEARING 18 CLEARING 19 CLEARING 19 CLEARING 19 CLEARING 10 CLEARING 10 CLEARING 10 CLEARING 10 CLEARING 11 CLEARING 11 CLEARING 12 CLEARING 13 CLEARING 14 ARCHER HEIGHTS 14 ARCHER HEIGHTS 14 BRIGHTON PARK 14 GAGE PARK 15 GAGE PARK 16 GAGE PARK 16 GAGE PARK 17 GAGE PARK 18 GAGE PARK 19 GAGE PAR | Verified Unverified Verified Unverified Verified Verified Verified Verified Verified | 3/2/1995 |
| 17-31-229-041-0000 17-31-213-014-0000 16-36-203-017-0000 16-24-315-014-0000 19-22-108-012-0000 19-22-108-012-0000 19-22-108-007-0000 19-22-108-007-0000 19-22-108-007-0000 19-22-108-007-0000 19-22-108-013-0000 19-22-108-013-0000 19-22-108-013-0000 19-22-108-013-0000 19-22-108-013-0000 19-22-108-013-0000 19-13-109-044-0000 19-17-100-026-0000 19-17-308-041-0000 19-17-308-041-0000 19-17-308-041-0000 19-11-101-001-0000 19-11-117-047-0000 19-11-215-002-0000 19-12-12-16-018-0000 19-12-12-16-019-0000 19-12-12-16-019-0000 19-12-12-16-019-0000 19-12-12-16-019-0000 19-12-12-16-019-0000 19-12-12-16-019-0000 19-12-12-16-019-0000 19-12-12-16-019-0000 19-12-12-16-019-0000 19-12-11-01-01-0000 19-12-11-01-01-01-0000 19-12-11-01-01-01-01-01-01-01-01-01-01-01-01- | 1644 W 35TH ST 1154 S ROBINSON ST 2438 W 34TH PL 2860 W CERMAK RD 6429 S CICERO AVE 6411 S CICERO AVE 6413 S CICERO AVE 6413 S CICERO AVE 6435 S CICERO AVE 6435 S CICERO AVE 6436 S CICERO AVE 6436 S CICERO AVE 6436 S CICERO AVE 5616 W 63RD PL 6427 S CICERO AVE 5624 W 63RD PL 6427 S CICERO AVE 5635 S NARRAGANSETT AVE 5601 S CICERO AVE 5633 S NARRAGANSETT AVE 5601 W 65TH ST 3717 W 49TH ST 3953 S PULASKI RD 4712 S KEDZIE AVE 4910 S WESTERN AVE 4910 S WESTERN AVE 4912 S WESTERN AVE 4912 S WESTERN AVE 4912 S WESTERN AVE 4912 S CICERO AVE 4844 S KEDZIE AVE 4925 ARTESIAN AVE 4922 S ARTESIAN AVE 4922 S ARTESIAN AVE 4918 S WESTERN AVE | Owned by City | RS-3 POS-2 RS-3 RS-3 RS-2 RS-1 RS-1 RS-1 RS-1 RS-1 RS-1 RS-1 RS-1 | 12 MCKINLEY PARK 12 MCKINLEY PARK 12 MCKINLEY PARK 12 SOUTH LAWNDALE 13 CLEARING 14 CLEARING 15 CLEARING 16 CLEARING 17 CLEARING 18 CLEARING 19 CLEARING 19 CLEARING 19 CLEARING 10 CLEARING 10 CLEARING 10 CLEARING 11 CLEARING 11 CLEARING 12 CLEARING 13 CLEARING 14 ARCHER HEIGHTS 15 ARCHER HEIGHTS 16 ARCHER HEIGHTS 16 ARCHER HEIGHTS 17 ARCHER HEIGHTS 18 ARCHER HEIGHTS 19 ARCHER HEIGHTS 19 ARCHER HEIGHTS 10 ARCHER HEIGHTS 11 ARCHER HEIGHTS 12 ARCHER HEIGHTS 13 ARCHER HEIGHTS 14 GAGE PARK 14 GAGE PARK 15 ARGE PARK 16 ARGE PARK 16 ARGE PARK 17 ARCHER HEIGHTS 18 ARCHER | Verified Unverified Verified Unverified Verified Verified Verified Verified Verified Verified Verified Verified | 3/2/1995 |
| 17-31-229-041-0000 17-31-213-014-0000 18-34-315-014-0000 18-24-315-014-0000 19-22-108-012-0000 19-22-108-012-0000 19-22-108-0000 19-22-108-0000 19-22-108-0000 19-22-108-013-0000 19-22-108-013-0000 19-22-108-013-0000 19-22-108-013-0000 19-22-108-013-0000 19-22-108-013-0000 19-22-108-013-0000 19-12-108-013-0000 19-13-109-044-0000 19-13-109-044-0000 19-17-100-026-0000 19-17-100-026-0000 19-17-100-026-0000 19-11-117-047-0000 16-14-106-001-0000 19-11-215-002-0000 19-12-216-018-0000 19-12-216-018-0000 19-12-216-019-0000 19-12-216-019-0000 19-12-216-019-0000 19-12-216-019-0000 19-12-216-019-0000 19-12-216-019-0000 19-12-216-019-0000 19-12-216-019-0000 19-12-216-019-0000 19-12-216-019-0000 19-12-216-019-0000 19-12-216-019-0000 19-12-216-019-0000 19-12-216-019-0000 19-12-216-019-0000 19-12-216-020-0000 19-12-216-020-0000 19-12-10-03-0000 19-12-10-03-0000 19-12-10-03-0000 19-12-10-03-0000 19-12-10-03-0000 19-12-10-03-0000 19-12-10-03-0000 19-12-10-03-0000 19-12-10-03-0000 19-12-10-03-0000 19-12-10-03-03-0000 19-12-10-03-0000 19-12-10-03-03-0000 20-19-211-031-0000 20-19-211-031-0000 20-19-211-031-0000 20-19-211-031-0000 20-19-211-031-0000 20-19-218-034-0000 20-19-218-034-0000 20-19-218-034-0000 | 1644 W 35TH ST 1154 S ROBINSON ST 2438 W 34TH PL 2860 W CERMAK RD 6429 S CICERO AVE 6411 S CICERO AVE 6411 S CICERO AVE 6411 S CICERO AVE 6417 S CICERO AVE 6417 S CICERO AVE 6418 S CICERO AVE 6418 S CICERO AVE 6425 S CICERO AVE 6425 S CICERO AVE 6433 S CICERO AVE 6433 S CICERO AVE 5616 W 63RD PL 6427 S CICERO AVE 5616 W 63RD PL 6423 S CICERO AVE 5610 S CICERO AVE 5611 S CICERO AVE 5612 W 60TH ST 4259 W 55TH ST 3717 W 49TH ST 3973 S PULASKI RD 4712 S KEDZIE AVE 4917 S CAMPBELL AVE 4910 S WESTERN AVE 4915 S CAMPBELL AVE 4925 W 55TH ST 4918 S CAMPBELL AVE 4925 S CICERO AVE 4941 S CAMPBELL AVE 4919 S CAMPBELL AVE 4919 S CAMPBELL AVE 4925 S ASTESIAN AVE 4919 S CAMPBELL AVE 4925 S ASTESIAN AVE 4919 S CAMPBELL AVE 4925 S ASTESIAN AVE 4919 S CAMPBELL AVE 4925 S WESTERN AVE 4919 S CAMPBELL AVE 4925 S ASTESIAN AVE 4919 S CAMPBELL AVE 4925 S ASTESIAN AVE 4918 S WESTERN AVE 4918 S WESTERN AVE 4921 S OKESTERN AVE 4918 S CASTESIAN AVE 4921 S CHRISTIANA AVE 5016 S CHRI | Owned by City | RS-3 POS-2 RS-3 RS-3 RS-2 B1-1 B1-1 B1-1 B1-1 B1-1 B1-1 B1-1 B1 | 12 MCKINLEY PARK 12 MCKINLEY PARK 12 MCKINLEY PARK 12 MCKINLEY PARK 13 CLEARING 14 CLEARING 15 CLEARING 16 CLEARING 17 CLEARING 18 CLEARING 19 CLEARING 19 CLEARING 19 CLEARING 19 CLEARING 10 CLEARING 10 CLEARING 10 CLEARING 10 CLEARING 10 CLEARING 11 CLEARING 11 CLEARING 12 CLEARING 13 CLEARING 14 GACHER HEIGHTS 14 ARCHER HEIGHTS 14 RACHER HEIGHTS 14 GAGE PARK 15 GAGE PARK 16 GAGE PARK 17 GAGE PARK 18 GAGE PARK 19 GAGE PARK 19 GAGE PARK 10 GAGE PARK 11 GAGE PARK 11 GAGE PARK 12 GAGE PARK 13 GAGE PARK 14 GAGE PARK 14 GAGE PARK 15 GAGE PARK 16 GAGE PARK 17 GAGE PARK 18 GRAFIELD RIDGE 18 GAGE PARK 19 GAGE PARK 19 GAGE PARK 10 GAGE PARK 11 GAGE PARK 11 GAGE PARK 12 GAGE PARK 13 GAGE PARK 14 GAGE PARK 14 GAGE PARK 15 GAGE PARK 16 GAGE PARK 17 GAGE PARK 18 GAGE PARK 19 GAGE PARK 19 GAGE PARK 19 GAGE PARK 10 GAGE PARK 10 GAGE PARK 11 GAGE PARK 12 GAGE PARK 13 GAGE PARK 14 GAGE PARK 14 GAGE PARK 15 GAGE PARK 16 GAGE PARK 17 GAGE PARK 18 GAGE PARK 19 GAGE | Verified Unverified Verified Unverified Verified Verified Verified Verified Verified Verified Verified Verified | 3/2/1995 |
| 17-31-229-041-0000 17-31-213-014-0000 18-36-203-017-0000 16-34-315-014-0000 19-22-108-012-0000 19-22-108-013-0000 19-22-108-013-0000 19-22-108-007-0000 19-22-108-007-0000 19-22-108-013-0000 19-22-108-013-0000 19-22-108-013-0000 19-22-108-013-0000 19-22-108-013-0000 19-22-108-013-0000 19-13-109-044-0000 19-13-109-049-0000 19-17-100-026-0000 19-17-100-026-0000 19-17-100-026-0000 19-17-100-026-0000 19-17-100-026-0000 19-17-100-0000 19-17-100-0000 19-11-117-047-0000 16-14-106-001-0000 19-12-215-002-0000 19-12-215-002-0000 19-12-215-003-0000 19-12-215-003-0000 19-12-215-003-0000 19-12-215-003-0000 19-12-215-003-0000 19-12-215-003-0000 19-12-215-003-0000 19-12-215-003-0000 19-12-215-003-0000 19-12-216-003-0000 19-12-216-003-0000 19-12-216-003-0000 19-12-216-003-0000 19-12-216-003-0000 19-12-216-003-0000 19-12-216-003-0000 19-12-208-028-0000 19-12-208-028-0000 19-12-208-028-0000 20-19-211-041-0000 20-19-211-041-0000 20-19-211-041-0000 20-19-211-041-0000 20-19-211-041-0000 20-19-218-034-0000 20-19-211-041-0000 20-19-228-032-0000 | 1644 W 35TH ST 1154 S ROBINSON ST 2438 W 34TH PL 2860 W CERMAK RD 6429 S CICERO AVE 6411 S CICERO AVE 6415 S CICERO AVE 6415 S CICERO AVE 6415 S CICERO AVE 6425 S CICERO AVE 6436 S CICERO AVE 6436 S CICERO AVE 6437 S CICERO AVE 6438 S CICERO AVE 6516 W 63RD PL 6427 S CICERO AVE 5616 W 63RD PL 6427 S CICERO AVE 5616 W 63RD PL 6428 S CICERO AVE 5612 W 63RD PL 6428 S CICERO AVE 5613 S ANARRAGANSETT AVE 5620 W 63RD PL 6122 W 60TH ST 4259 W 55TH ST 3717 W 49TH ST 3953 S PULASKI RD 4712 S KEDZIE AVE 4910 S WESTERN AVE 4910 S WESTERN AVE 4915 S CAMPBELL AVE 4915 S CAMPBELL AVE 4915 S CAMPBELL AVE 4921 S ARTESIAN AVE 4926 S WESTERN AVE 4968 S WESTERN AVE 4968 S WESTERN AVE 4918 S WESTERN AVE 49318 S WESTERN AVE 4932 S ARTESIAN AVE 49318 S WESTERN AVE 4932 S ARTESIAN AVE 49318 S WESTERN AVE 4932 S ARTESIAN AVE 4932 S ARTESIAN AVE 49318 S WESTERN AVE 4932 S ARTESIAN AVE 49318 S WESTERN AVE 4932 S ARTESIAN AVE 4932 S ARTESIAN AVE 4932 S ARTESIAN AVE 4932 S ARTESIAN AVE 4932 S WESTERN AVE 4932 S ARTESIAN AVE 5043 S WESTERN AVE 4943 S WESTERN AVE 4944 S REDEMITAGE AVE 6340 S WEOD ST 6448 S WOOD ST 6448 S WOOD ST 6642 S HONORE ST 6636 S HERMITAGE AVE | Owned by City | RS-3 POS-2 RS-3 B3-2 B1-1 B1-1 B1-1 B1-1 B1-1 B1-1 B1-1 B1 | 12 MCKINLEY PARK 12 MCKINLEY PARK 12 MCKINLEY PARK 12 SOUTH LAWNDALE 13 CLEARING 14 CLEARING 15 CLEARING 16 CLEARING 17 CLEARING 18 CLEARING 19 CLEARING 19 CLEARING 19 CLEARING 10 CLEARING 10 CLEARING 10 CLEARING 11 CLEARING 11 CLEARING 12 CLEARING 13 CLEARING 14 ARCHER HEIGHTS 14 ARCHER HEIGHTS 14 BRIGHTON PARK 14 GAGE PARK 15 GAGE PARK 16 GAGE PARK 16 GAGE PARK 17 GAGE PARK 18 GAGE PARK 19 GAGE PARK 19 GAGE PARK 19 GAGE PARK 10 GAGE PARK 11 GAGE PARK 11 GAGE PARK 12 GAGE PARK 13 GAGE PARK 14 GAGE PARK 15 GAGE PARK 16 GAGE PARK 17 GAGE PARK 18 GAGE PARK 19 GAGE PARK 19 GAGE PARK 19 GAGE PARK 10 GAGE PARK 10 GAGE PARK 11 GAGE PARK 12 GAGE PARK 13 GAGE PARK 14 GAGE PARK 15 GAGE PARK 16 GAGE PARK 17 GAGE PARK 18 GAGE PARK 19 GAGE PARK 19 GAGE PARK 19 GAGE PARK 10 GAGE PARK 10 GAGE PARK 10 GAGE PARK 11 GAGE PARK 12 GAGE PARK 13 GAGE PARK 14 GAGE PARK 15 GAGE PARK 16 GAGE PARK 17 GAGE PARK 18 GAGE PARK 19 GAGE PARK 19 GAGE PARK 19 GAGE PARK 10 GAGE PARK 10 GAGE PARK 10 GAGE PARK 10 GAGE PARK 11 GAGE PARK 11 GAGE PARK 12 GAGE PARK 13 GAGE PARK 14 GAGE PARK 15 GAGE PARK 16 GAGE PARK 17 GAGE PARK 18 GAGE PARK 19 GAGE PARK 19 GAGE PARK 19 GAGE PARK 10 GAGE PARK 11 GAGE PARK 11 GAGE PARK 11 GAGE PARK 12 GAGE PARK 13 GAGE PARK 14 GAGE PARK 15 GAGE PARK 16 GAGE PARK 17 GAGE PARK 18 GAGE PARK 19 GAGE PARK 19 GAGE PARK 10 GAGE PARK 11 GAGE PARK 11 GAGE PARK 11 GAGE PA | Verified Unverified Verified Unverified Verified Verified Verified Verified Verified Verified Verified Verified Verified | 3/2/1995 |
| 17-31-229-041-0000 17-31-213-014-0000 17-31-213-014-0000 18-34-315-014-0000 19-22-108-012-0000 19-22-108-012-0000 19-22-108-007-0000 19-22-108-007-0000 19-22-108-007-0000 19-22-108-013-0000 19-22-108-013-0000 19-22-108-013-0000 19-22-108-013-0000 19-22-108-013-0000 19-22-108-013-0000 19-22-108-013-0000 19-12-108-019-0000 19-17-100-026-0000 19-17-100-026-0000 19-17-100-026-0000 19-11-117-047-0000 19-11-117-047-0000 19-11-215-002-0000 19-11-215-002-0000 19-11-215-002-0000 19-11-215-003-0000 19-12-215-003-0000 19-12-215-003-0000 19-12-215-003-0000 19-12-215-003-0000 19-12-215-003-0000 19-12-215-003-0000 19-12-215-003-0000 19-12-216-021-0000 19-12-216-021-0000 19-12-216-037-0000 19-12-216-037-0000 19-12-216-037-0000 19-12-216-037-0000 19-12-216-037-0000 19-12-216-037-0000 19-12-216-037-0000 19-12-216-037-0000 19-12-216-037-0000 19-12-216-037-0000 19-12-216-037-0000 19-12-216-037-0000 19-12-216-038-0000 19-12-208-038-0000 19-12-208-038-0000 19-12-11-037-0000 20-19-211-037-0000 20-19-211-037-0000 20-19-211-037-0000 20-19-211-037-0000 20-19-211-037-0000 20-19-211-037-0000 20-19-211-037-0000 20-19-211-037-0000 20-19-211-037-0000 20-19-211-037-0000 20-19-211-037-0000 20-19-211-037-0000 20-19-211-037-0000 | 1644 W 35TH ST 3154 S ROBINSON ST 2438 W 34TH PL 2860 W CERMAK RD 6429 S CICERO AVE 6411 S CICERO AVE 6412 S CICERO AVE 6413 S CICERO AVE 6415 S CICERO AVE 6425 S CICERO AVE 6426 S CICERO AVE 6426 S CICERO AVE 6427 S CICERO AVE 5616 W 63RD PL 6427 S CICERO AVE 5624 W 63RD PL 6423 S CICERO AVE 5620 W 63RD PL 6423 S CICERO AVE 5620 W 63RD PL 6122 W 60TH ST 4259 W 55TH ST 3717 W 49TH ST 3953 S PULASKI RD 4712 S KEDZIE AVE 4917 S CAMPBELL AVE 4915 S CAMPBELL AVE 4915 S WESTERN AVE 4915 S CAMPBELL AVE 4922 S ARTESIAN AVE 4922 S ARTESIAN AVE 4925 A STESIAN AVE 4916 S WESTERN AVE 4916 S WESTERN AVE 4916 S WESTERN AVE 4925 S CICERO AVE 5405 S CHRISTIAN AVE 4916 S WESTERN AVE 4918 S WESTERN AVE 4918 S WESTERN AVE 4918 S WESTERN AVE 4918 S WESTERN AVE 4923 S ARTESIAN AVE 4932 S ARTESIAN AVE 5227 S CICERO AVE 5016 S CHRISTIANA AVE 5232 W 48TH ST 5016 S CHRISTIANA AVE 5232 W 5016 S CHRISTI | Owned by City | RS-3 POS-2 RS-3 RS-3 RS-2 B1-1 B1-1 B1-1 B1-1 B1-1 B1-1 B1-1 B1 | 12 MCKINLEY PARK 12 MCKINLEY PARK 12 MCKINLEY PARK 12 SOUTH LAWNDALE 13 CLEARING 14 CLEARING 15 CLEARING 16 CLEARING 17 CLEARING 18 CLEARING 19 CLEARING 19 CLEARING 19 CLEARING 10 CLEARING 10 CLEARING 10 CLEARING 11 CLEARING 11 CLEARING 11 CLEARING 12 CLEARING 13 WEST ELSDON 14 ARCHER HEIGHTS 14 ARCHER HEIGHTS 14 RACHER HEIGHTS 14 GAGE PARK 15 GAGE PARK 16 GAGE PARK 16 GAGE PARK 17 GAGE PARK 18 BRIGHTON PARK 18 GAGE PARK 19 | Verified Unverified Verified Unverified Verified | 3/2/1995 |
| 17-31-229-041-0000 17-31-213-014-0000 16-36-203-017-0000 16-34-315-014-0000 19-22-108-012-0000 19-22-108-013-0000 19-22-108-0000 19-22-108-0000 19-22-108-0000 19-22-108-0000 19-22-108-013-0000 19-22-108-013-0000 19-22-108-013-0000 19-22-108-013-0000 19-22-108-013-0000 19-22-108-013-0000 19-22-108-013-0000 19-13-109-044-0000 19-13-109-044-0000 19-17-100-026-0000 19-17-100-026-0000 19-17-100-026-0000 19-11-117-047-0000 16-14-106-001-0000 19-112-215-002-0000 19-112-215-002-0000 19-12-216-018-0000 19-12-216-019-0000 19-12-216-019-0000 19-12-216-019-0000 19-12-216-019-0000 19-12-216-019-0000 19-12-216-019-0000 19-12-216-019-0000 19-12-216-019-0000 19-12-216-019-0000 19-12-216-019-0000 19-12-216-019-0000 19-12-216-019-0000 19-12-216-020-0000 19-12-216-020-0000 19-12-216-020-0000 19-12-216-020-0000 19-12-216-037-00000 19-12-216-037-00000 19-12-216-038-00000 19-12-216-038-00000 19-12-216-038-00000 19-12-216-038-00000 19-12-216-038-00000 19-12-218-038-00000 20-19-218-038-00000 20-19-218-038-00000 20-19-228-032-00000 20-18-212-0022-00000 20-18-212-0022-00000 20-18-212-0022-00000 20-18-212-0022-00000 20-18-212-0022-00000 20-18-212-0022-00000 20-18-212-0022-00000 20-18-212-0022-00000 20-18-212-0022-00000 20-18-212-0022-00000 20-18-212-0022-00000 20-18-212-0022-00000 20-18-212-0022-00000 20-18-212-0022-00000 20-18-212-0022-00000 20-18-212-0022-00000 20-18-212-0022-00000 20-18-212-0022-00000 20-18-212-0022-00000 20-18-212-00000 20-18-212-0022-00000 20-18-212-0022-00000 20-18-212-00000 20-18-212-0022-00000 20-18-212-0022-00000 20-18-212-0022-00000 20-18-212-0022-00000 20-18-212-0022-00000 20-18-212-0022-00000 20-18-212-0022-00000 20-18-212-0022-00000 20-18-212-0022-00000 20-18-212-0022-00000 20-18-212-0022-00000 20-18-212-0022-00000 20-18-212-0022-00000 20-18-212-0022-00000 20-18-212-0022-00000 20-18-212-0022-00000 20-18-212-0022-00000 20-18-212-0022-00000 | 1644 W 35TH ST 1154 S ROBINSON ST 2438 W 34TH PL 2860 W CERMAK RD 6429 S CICERO AVE 6411 S CICERO AVE 6411 S CICERO AVE 6411 S CICERO AVE 6417 S CICERO AVE 6417 S CICERO AVE 6418 S CICERO AVE 6418 S CICERO AVE 6425 S CICERO AVE 6425 S CICERO AVE 6433 S CICERO AVE 65616 W 63RD PL 6427 S CICERO AVE 5601 S CICERO AVE 5602 W 63RD PL 6122 W 60TH ST 4259 W 55TH ST 3717 W 49TH ST 3953 S PULASKI RD 4712 S KEDZIE AVE 4910 S WESTERN AVE 4910 S WESTERN AVE 4915 S CAMPBELL AVE 4915 S CAMPBELL AVE 4263 W 45TH ST 4919 S CAMPBELL AVE 4263 W 45TH ST 4919 S CAMPBELL AVE 4925 S ARTESIAN AVE 4918 S WESTERN AVE 4921 S ARTESIAN AVE 4921 S ARTESIAN AVE 4921 S ARTESIAN AVE 4923 S ARTESIAN AVE 4938 S WESTERN AVE 5016 S CHRISTIANA AVE 5038 W SATH ST 4516 S SPRINGFIELD AVE 6340 S WOOD ST 6448 S WOOD ST 6448 S WOOD ST 6448 S WOOD ST 6636 S HERMITAGE AVE 6500 S HERMITAGE AVE 6500 S HERMITAGE AVE | Owned by City Ow | RS-3 POS-2 RS-3 RS-3 RS-2 B1-1 B1-1 B1-1 B1-1 B1-1 B1-1 B1-1 B1 | 12 MCKINLEY PARK 12 MCKINLEY PARK 12 MCKINLEY PARK 12 MCKINLEY PARK 13 CLEARING 14 CLEARING 15 CLEARING 16 CLEARING 17 CLEARING 18 CLEARING 19 CLEARING 19 CLEARING 19 CLEARING 19 CLEARING 10 CLEARING 10 CLEARING 10 CLEARING 10 CLEARING 11 CLEARING 11 CLEARING 12 CLEARING 13 CLEARING 14 ARCHER HEIGHTS 14 ARCHER HEIGHTS 14 BRIGHTON PARK 14 GAGE PARK 15 GAGE PARK 16 GAGE PARK 17 GAGE PARK 18 GRIGHTON PARK 18 GAGE PARK 19 GAGE PARK 19 GAGE PARK 10 GAGE PARK 11 GAGE PARK 11 GAGE PARK 12 GAGE PARK 13 GAGE PARK 14 GAGE PARK 14 GAGE PARK 15 GAGE PARK 16 GAGE PARK 17 GAGE PARK 18 GAGE PARK 19 GAGE PARK 19 GAGE PARK 19 GAGE PARK 10 GAGE PARK 10 GAGE PARK 11 GAGE PARK 12 GAGE PARK 13 GAGE PARK 14 GAGE PARK 15 GAGE PARK 16 GAGE PARK 17 GAGE PARK 18 GAGE PARK 19 GAGE PARK 19 GAGE PARK 19 GAGE PARK 10 GAGE PARK 10 GAGE PARK 10 GAGE PARK 11 GAGE PARK 12 GAGE PARK 13 GAGE PARK 14 GAGE PARK 15 GAGE PARK 16 GAGE PARK 17 GAGE PARK 18 GAGE PARK 19 GAGE PARK 19 GAGE PARK 19 GAGE PARK 19 GAGE PARK 10 GAGE PARK 10 GAGE PARK 10 GAGE PARK 11 GAGE PARK 12 GAGE PARK 13 GAGE PARK 14 GAGE PARK 15 GAGE PARK 16 GAGE PARK 17 GAGE PARK 18 GAGE PARK 19 GAGE PARK 19 GAGE PARK 19 GAGE PARK 10 GAGE PARK 11 GAGE PARK 11 GAGE PARK 12 GAGE PARK 13 GAGE PARK 14 GAGE PARK 15 GAGE PARK 16 GAGE PARK 17 GAGE PARK 18 GAGE PARK 19 GAGE PARK 19 GAGE PARK 19 GAGE PARK 10 GAGE | Verified Unverified Verified Unverified Verified | 3/2/1995 |
| 17-31-229-041-0000 17-31-213-014-0000 18-36-203-017-0000 16-34-315-014-0000 19-22-108-012-0000 19-22-108-012-0000 19-22-108-0000 19-22-108-0000 19-22-108-0000 19-22-108-0000 19-22-108-010-0000 19-22-108-013-0000 19-22-108-013-0000 19-22-108-013-0000 19-22-108-013-0000 19-22-108-013-0000 19-22-108-013-0000 19-13-109-044-0000 19-17-100-026-0000 19-17-100-026-0000 19-17-308-041-0000 19-17-308-041-0000 19-17-308-041-0000 19-11-101-038-0000 19-11-215-002-0000 19-11-215-002-0000 19-12-215-002-0000 19-12-215-002-0000 19-12-215-002-0000 19-12-215-002-0000 19-12-215-002-0000 19-12-215-002-0000 19-12-215-002-0000 19-12-215-002-0000 19-12-216-021-0000 19-12-216-021-0000 19-12-216-021-0000 19-12-216-021-0000 19-12-216-021-0000 19-12-216-021-0000 19-12-216-021-0000 19-12-216-021-0000 19-12-216-021-0000 19-12-216-021-0000 19-12-216-021-0000 19-12-216-021-0000 19-12-216-021-0000 19-12-216-021-0000 19-12-10-02-0000 19-12-10-02-0000 19-12-10-02-0000 19-12-10-02-0000 19-12-10-02-0000 19-12-10-02-0000 19-12-10-02-0000 19-12-10-02-0000 19-12-10-02-0000 19-12-218-034-0000 20-19-211-041-0000 20-19-218-034-0000 20-19-218-034-0000 20-19-218-034-0000 20-18-411-032-0000 20-18-411-032-0000 20-18-411-032-0000 | 1644 W 35TH ST 3154 S ROBINSON ST 2438 W 34TH PL 2860 W CERMAK RD 6429 S CICERO AVE 6411 S CICERO AVE 6411 S CICERO AVE 6411 S CICERO AVE 6411 S CICERO AVE 6415 S CICERO AVE 6415 S CICERO AVE 6415 S CICERO AVE 6425 S CICERO AVE 6436 S CICERO AVE 6436 S CICERO AVE 6436 S CICERO AVE 6437 S CICERO AVE 6438 S CICERO AVE 6501 W 63RD PL 6427 S CICERO AVE 5601 S CICERO AVE 5602 W 63RD PL 6122 W 60TH ST 4259 W 55TH ST 3717 W 49TH ST 3953 S PULASKI RD 4712 S KEDZIE AVE 4910 S WESTERN AVE 4910 S WESTERN AVE 4915 S CAMPBELL AVE 4915 S CAMPBELL AVE 4915 S CAMPBELL AVE 4921 S WESTERN AVE 4921 S ATTESIAN AVE 4921 S ATTESIAN AVE 4921 S WESTERN AVE 4921 S WESTERN AVE 4921 S WESTERN AVE 4931 S WESTERN AVE 4932 S ARTESIAN AVE 5227 S CICERO AVE 5237 S CICERO AVE 5248 S WOOD ST 6448 S WOOD ST 6448 S WOOD ST 6542 S HERMITAGE AVE 5602 S HERMITAGE AVE 5603 S HERMITAGE AVE | Owned by City | RS-3 POS-2 RS-3 B3-2 B1-1 B1-1 B1-1 B1-1 B1-1 B1-1 B1-1 B1 | 12 MCKINLEY PARK 12 MCKINLEY PARK 12 MCKINLEY PARK 12 MCKINLEY PARK 13 CLEARING 14 CLEARING 15 CLEARING 16 CLEARING 17 CLEARING 18 CLEARING 19 CLEARING 19 CLEARING 19 CLEARING 10 CLEARING 10 CLEARING 10 CLEARING 10 CLEARING 11 CLEARING 11 CLEARING 12 CLEARING 13 CLEARING 14 ARCHER HEIGHTS 14 ARCHER HEIGHTS 14 ARCHER HEIGHTS 14 BRIGHTON PARK 14 GAGE PARK 15 GAGE PARK 16 GAGE PARK 17 GAGE PARK 18 GAGE PARK 19 GAGE PARK 10 GAG | Verified Unverified Verified Unverified Verified Unverified Verified | 3/2/1995 |
| 17-31-229-041-0000 17-31-213-014-0000 16-36-203-017-0000 16-34-315-014-0000 19-22-108-012-0000 19-22-108-013-0000 19-22-108-0000 19-22-108-0000 19-22-108-0000 19-22-108-0000 19-22-108-013-0000 19-22-108-013-0000 19-22-108-013-0000 19-22-108-013-0000 19-22-108-013-0000 19-22-108-013-0000 19-22-108-013-0000 19-13-109-044-0000 19-13-109-044-0000 19-17-100-026-0000 19-17-100-026-0000 19-17-100-026-0000 19-11-117-047-0000 16-14-106-001-0000 19-112-215-002-0000 19-112-215-002-0000 19-12-216-018-0000 19-12-216-019-0000 19-12-216-019-0000 19-12-216-019-0000 19-12-216-019-0000 19-12-216-019-0000 19-12-216-019-0000 19-12-216-019-0000 19-12-216-019-0000 19-12-216-019-0000 19-12-216-019-0000 19-12-216-019-0000 19-12-216-019-0000 19-12-216-020-0000 19-12-216-020-0000 19-12-216-020-0000 19-12-216-020-0000 19-12-216-037-00000 19-12-216-037-00000 19-12-216-038-00000 19-12-216-038-00000 19-12-216-038-00000 19-12-216-038-00000 19-12-216-038-00000 19-12-218-038-00000 20-19-218-038-00000 20-19-218-038-00000 20-19-228-032-00000 20-18-212-0022-00000 20-18-212-0022-00000 20-18-212-0022-00000 20-18-212-0022-00000 20-18-212-0022-00000 20-18-212-0022-00000 20-18-212-0022-00000 20-18-212-0022-00000 20-18-212-0022-00000 20-18-212-0022-00000 20-18-212-0022-00000 20-18-212-0022-00000 20-18-212-0022-00000 20-18-212-0022-00000 20-18-212-0022-00000 20-18-212-0022-00000 20-18-212-0022-00000 20-18-212-0022-00000 20-18-212-0022-00000 20-18-212-00000 20-18-212-0022-00000 20-18-212-0022-00000 20-18-212-00000 20-18-212-0022-00000 20-18-212-0022-00000 20-18-212-0022-00000 20-18-212-0022-00000 20-18-212-0022-00000 20-18-212-0022-00000 20-18-212-0022-00000 20-18-212-0022-00000 20-18-212-0022-00000 20-18-212-0022-00000 20-18-212-0022-00000 20-18-212-0022-00000 20-18-212-0022-00000 20-18-212-0022-00000 20-18-212-0022-00000 20-18-212-0022-00000 20-18-212-0022-00000 20-18-212-0022-00000 | 1644 W 35TH ST 1154 S ROBINSON ST 2438 W 34TH PL 2860 W CERMAK RD 6429 S CICERO AVE 6411 S CICERO AVE 6411 S CICERO AVE 6411 S CICERO AVE 6417 S CICERO AVE 6417 S CICERO AVE 6418 S CICERO AVE 6418 S CICERO AVE 6425 S CICERO AVE 6425 S CICERO AVE 6433 S CICERO AVE 65616 W 63RD PL 6427 S CICERO AVE 5601 S CICERO AVE 5602 W 63RD PL 6122 W 60TH ST 4259 W 55TH ST 3717 W 49TH ST 3953 S PULASKI RD 4712 S KEDZIE AVE 4910 S WESTERN AVE 4910 S WESTERN AVE 4915 S CAMPBELL AVE 4915 S CAMPBELL AVE 4263 W 45TH ST 4919 S CAMPBELL AVE 4263 W 45TH ST 4919 S CAMPBELL AVE 4925 S ARTESIAN AVE 4918 S WESTERN AVE 4921 S ARTESIAN AVE 4921 S ARTESIAN AVE 4921 S ARTESIAN AVE 4923 S ARTESIAN AVE 4938 S WESTERN AVE 5016 S CHRISTIANA AVE 5038 W SATH ST 4516 S SPRINGFIELD AVE 6340 S WOOD ST 6448 S WOOD ST 6448 S WOOD ST 6448 S WOOD ST 6636 S HERMITAGE AVE 6500 S HERMITAGE AVE 6500 S HERMITAGE AVE | Owned by City Ow | RS-3 POS-2 RS-3 RS-3 RS-2 B1-1 B1-1 B1-1 B1-1 B1-1 B1-1 B1-1 B1 | 12 MCKINLEY PARK 12 MCKINLEY PARK 12 MCKINLEY PARK 12 MCKINLEY PARK 13 CLEARING 14 CLEARING 15 CLEARING 16 CLEARING 17 CLEARING 18 CLEARING 19 CLEARING 19 CLEARING 19 CLEARING 19 CLEARING 10 CLEARING 10 CLEARING 10 CLEARING 10 CLEARING 11 CLEARING 11 CLEARING 12 CLEARING 13 CLEARING 14 ARCHER HEIGHTS 14 ARCHER HEIGHTS 14 BRIGHTON PARK 14 GAGE PARK 15 GAGE PARK 16 GAGE PARK 17 GAGE PARK 18 GRIGHTON PARK 18 GAGE PARK 19 GAGE PARK 19 GAGE PARK 10 GAGE PARK 11 GAGE PARK 11 GAGE PARK 12 GAGE PARK 13 GAGE PARK 14 GAGE PARK 14 GAGE PARK 15 GAGE PARK 16 GAGE PARK 17 GAGE PARK 18 GAGE PARK 19 GAGE PARK 19 GAGE PARK 19 GAGE PARK 10 GAGE PARK 10 GAGE PARK 11 GAGE PARK 12 GAGE PARK 13 GAGE PARK 14 GAGE PARK 15 GAGE PARK 16 GAGE PARK 17 GAGE PARK 18 GAGE PARK 19 GAGE PARK 19 GAGE PARK 19 GAGE PARK 10 GAGE PARK 10 GAGE PARK 10 GAGE PARK 11 GAGE PARK 12 GAGE PARK 13 GAGE PARK 14 GAGE PARK 15 GAGE PARK 16 GAGE PARK 17 GAGE PARK 18 GAGE PARK 19 GAGE PARK 19 GAGE PARK 19 GAGE PARK 19 GAGE PARK 10 GAGE PARK 10 GAGE PARK 10 GAGE PARK 11 GAGE PARK 12 GAGE PARK 13 GAGE PARK 14 GAGE PARK 15 GAGE PARK 16 GAGE PARK 17 GAGE PARK 18 GAGE PARK 19 GAGE PARK 19 GAGE PARK 19 GAGE PARK 10 GAGE PARK 11 GAGE PARK 11 GAGE PARK 12 GAGE PARK 13 GAGE PARK 14 GAGE PARK 15 GAGE PARK 16 GAGE PARK 17 GAGE PARK 18 GAGE PARK 19 GAGE PARK 19 GAGE PARK 19 GAGE PARK 10 GAGE | Verified Unverified Verified Unverified Verified | 3/2/1995 |

| 20-18-403-002-0000 | 1825 W 59TH ST | Owned by City - | B1-1 | 15 WEST ENGLEWOOD | Unverified | |
|--------------------|-----------------------|-----------------|--------|--------------------------------------|--------------------|--------------|
| 20-18-428-033-0000 | 1752 W 63RD ST | Owned by City - | RS-3 | 15 WEST ENGLEWOOD | Unverified | |
| 20-18-428-039-0000 | 1736 W 63RD ST | Owned by City - | RS-3 | 15 WEST ENGLEWOOD | Unverified | |
| 20-18-208-003-0000 | 5607 S DAMEN AVE | Owned by City - | B1-1 | 15 WEST ENGLEWOOD | Unverified | |
| 20-18-427-001-0000 | 6201 S HONORE ST | Owned by City - | RS-3 | 15 WEST ENGLEWOOD | Unverified | |
| 20-18-427-040-0000 | 1814 W 63RD ST | Owned by City - | RS-3 | 15 WEST ENGLEWOOD | Unverified | |
| 20-19-223-031-0000 | 6526 S ASHLAND AVE | Owned by City - | C1-2 | 15 WEST ENGLEWOOD | Verified | 7/31/1992 - |
| 20-19-216-036-0000 | 6538 S WINCHESTER AVE | Owned by City - | RS-3 | 15 WEST ENGLEWOOD | Unverified | |
| 20-19-203-007-0000 | 1805 W 63RD ST | Owned by City - | RS-3 | 15 WEST ENGLEWOOD | Unverified | = = |
| 19-13-208-021-0000 | 5600 S MAPLEWOOD AVE | Owned by City - | RS-3 | 15 GAGE PARK | Verified | 6/6/1989 - |
| 20-18-426-041-0000 | 1840 W 63RD ST | Owned by City - | RS-3 | 15 WEST ENGLEWOOD | Verified | 4/24/2001 - |
| 20-07-106-003-0000 | 2245 W 48TH PL | Owned by City - | M2-2 | 15 NEW CITY | Unverified | = = |
| 20-06-403-001-0000 | 4301 S WOOD ST | Owned by City - | RT-4 | 15 NEW CITY | Verified | 10/6/1994 - |
| 20-18-412-037-0000 | 1756 W 61ST ST | Owned by City - | RT-4 | 15 WEST ENGLEWOOD | Unverified | |
| 20-18-414-028-0000 | 6030 S MARSHFIELD AVE | Owned by City - | RS-3 | 15 WEST ENGLEWOOD | Unverified | |
| 20-18-226-029-0000 | 1856 W 59TH ST | Owned by City - | M1-1 | 15 WEST ENGLEWOOD | Unverified | |
| 20-18-404-037-0000 | 5934 S HERMITAGE AVE | Owned by City - | RS-3 | 15 WEST ENGLEWOOD | Unverified | |
| 20-18-208-002-0000 | 5603 S DAMEN AVE | Owned by City - | B1-1 | 15 WEST ENGLEWOOD | Unverified | |
| 20-18-426-038-0000 | 1848 W 63RD ST | Owned by City - | RS-3 | 15 WEST ENGLEWOOD | Unverified | |
| 20-18-427-043-0000 | 1808 W 63RD ST | Owned by City - | RS-3 | 15 WEST ENGLEWOOD | Unverified | _ |
| 20-19-229-002-0000 | 6603 S HERMITAGE AVE | Owned by City - | RS-3 | 15 WEST ENGLEWOOD | Unverified | |
| 20-19-204-015-0000 | 6337 S WOOD ST | Owned by City - | RS-3 | 15 WEST ENGLEWOOD | Unverified | |
| 20-18-426-033-0000 | 6240 S HONORE ST | Owned by City - | RS-3 | 15 WEST ENGLEWOOD | Partially Verified | 12/27/2005 - |
| 20-18-226-002-0000 | 1855 W 58TH ST | Owned by City - | RS-3 | 15 WEST ENGLEWOOD | Verified | 3/5/2012 - |
| 20-19-220-008-0000 | 6525 S WOOD ST | Owned by City - | RS-3 | 15 WEST ENGLEWOOD | Verified | 1/12/1995 - |
| 20-07-203-022-0000 | 4749 S HONORE ST | Owned by City - | RS-3 | 15 NEW CITY | Unverified | |
| 20-06-408-035-0000 | 4424 S WOOD ST | Owned by City - | RS-3 | 15 NEW CITY | Unverified | |
| 20-06-408-037-0000 | 4428 S WOOD ST | Owned by City - | RS-3 | 15 NEW CITY | Unverified | - |
| 20-18-413-014-0000 | 6035 S HERMITAGE AVE | Owned by City - | RS-3 | 15 WEST ENGLEWOOD | Partially Verified | 4/9/1999 - |
| 19-12-209-014-0000 | 2512 W 48TH ST | Owned by City - | RM-4.5 | 15 BRIGHTON PARK | Verified | 3/31/1992 - |
| 20-19-206-009-0000 | 1633 W 63RD ST | Owned by City - | RS-3 | 15 WEST ENGLEWOOD | Verified | 1/27/1999 - |
| 19-01-301-012-0000 | 4363 S TROY ST | Owned by City - | RS-3 | 15 BRIGHTON PARK | Verified | 6/30/1980 - |
| 20-18-219-007-0000 | 5719 S HONORE ST | Owned by City - | RS-3 | 15 WEST ENGLEWOOD | Unverified | |
| 20-18-420-011-0000 | 6127 S WOOD ST | Owned by City - | RS-3 | 15 WEST ENGLEWOOD | Unverified | - |
| 20-18-420-011-0000 | 6138 S HERMITAGE AVE | Owned by City - | RS-3 | 15 WEST ENGLEWOOD 15 WEST ENGLEWOOD | Unverified | - |
| 20-18-401-001-0000 | 1925 W 59TH ST | Owned by City - | C1-1 | 15 WEST ENGLEWOOD | Unverified | |
| 20-18-208-005-0000 | 5615 S DAMEN AVE | Owned by City - | B1-1 | 15 WEST ENGLEWOOD | Unverified | - |
| | 5601 S WOLCOTT AVE | | RS-3 | 15 WEST ENGLEWOOD | Unverified | |
| 20-18-210-001-0000 | 5603 S HERMITAGE AVE | Owned by City - | | | | - |
| 20-18-213-002-0000 | | Owned by City - | RS-3 | 15 WEST ENGLEWOOD | Unverified | - |
| 20-18-427-004-0000 | 6209 S HONORE ST | Owned by City - | RS-3 | 15 WEST ENGLEWOOD | Unverified | - |
| 20-18-427-010-0000 | 6225 S HONORE ST | Owned by City - | RS-3 | 15 WEST ENGLEWOOD | Unverified | - |
| 20-18-427-041-0000 | 1812 W 63RD ST | Owned by City - | RS-3 | 15 WEST ENGLEWOOD | Unverified | - |
| 20-19-211-026-0000 | 6408 S WOOD ST | Owned by City - | RS-3 | 15 WEST ENGLEWOOD | Unverified | - |
| 20-19-215-029-0000 | 6422 S ASHLAND AVE | Owned by City - | C1-2 | 15 WEST ENGLEWOOD | Unverified | - |
| 20-18-428-012-0000 | 6235 S WOOD ST | Owned by City - | RS-3 | 15 WEST ENGLEWOOD | Verified | 11/21/2005 - |
| 20-18-415-011-0000 | 6035 S MARSHFIELD AVE | Owned by City - | RS-3 | 15 WEST ENGLEWOOD | Verified | 8/19/2011 - |
| 20-18-425-018-0000 | 6200 S WOLCOTT AVE | Owned by City - | RS-3 | 15 WEST ENGLEWOOD | Unverified | = = |
| 20-18-427-026-0000 | 6220 S WOOD ST | Owned by City - | RS-3 | 15 WEST ENGLEWOOD | Unverified | - |
| 20-18-427-033-0000 | 6238 S WOOD ST | Owned by City - | RS-3 | 15 WEST ENGLEWOOD | Unverified | - |
| 20-19-223-032-0000 | 6528 S ASHLAND AVE | Owned by City - | C1-2 | 15 WEST ENGLEWOOD | Verified | 5/5/2005 - |
| 20-18-425-044-0000 | 6217 S WINCHESTER AVE | Owned by City - | RS-3 | 15 WEST ENGLEWOOD | Verified | 1/20/2017 - |
| 20-18-424-022-0000 | 6226 S WINCHESTER AVE | Owned by City - | RS-3 | 15 WEST ENGLEWOOD | Verified | 9/20/1984 - |
| 20-19-226-021-0000 | 6610 S HONORE ST | Owned by City - | RS-3 | 15 WEST ENGLEWOOD | Verified | 8/5/1986 - |
| 20-19-202-008-0000 | 1839 W 63RD ST | Owned by City - | RS-3 | 15 WEST ENGLEWOOD | Partially Verified | |
| 20-18-425-041-0000 | 1906 W 63RD ST | Owned by City - | RS-3 | 15 WEST ENGLEWOOD | Verified | 10/1/1982 - |
| 20-18-420-043-0000 | 6148 S HERMITAGE AVE | Owned by City - | RS-3 | 15 WEST ENGLEWOOD | Unverified | = = |
| 20-18-420-046-0000 | 6154 S HERMITAGE AVE | Owned by City - | RS-3 | 15 WEST ENGLEWOOD | Unverified | |
| 20-18-404-038-0000 | 5938 S HERMITAGE AVE | Owned by City - | RS-3 | 15 WEST ENGLEWOOD | Unverified | |
| 20-18-428-035-0000 | 1746 W 63RD ST | Owned by City - | RS-3 | 15 WEST ENGLEWOOD | Unverified | _ |
| 20-18-425-004-0000 | 6211 S WINCHESTER AVE | Owned by City - | RS-3 | 15 WEST ENGLEWOOD | Verified | 12/15/1995 - |
| 20-19-203-027-0000 | 6324 S WOOD ST | Owned by City - | RS-3 | 15 WEST ENGLEWOOD | Unverified | |
| 20-18-428-027-0000 | 6234 S HERMITAGE AVE | Owned by City - | RS-3 | 15 WEST ENGLEWOOD | Verified | 3/19/1991 - |
| 20-18-426-045-0000 | 1834 W 63RD ST | Owned by City - | RS-3 | 15 WEST ENGLEWOOD | Verified | 4/15/2005 - |
| 20-18-429-041-0000 | 1706 W 63RD ST | Owned by City - | RS-3 | 15 WEST ENGLEWOOD | Verified | 12/17/1973 - |
| 20-07-106-004-0000 | 2316 W 48TH PL | Owned by City - | M2-2 | 15 NEW CITY | Unverified | |
| 20-06-408-001-0000 | 4401 S HONORE ST | Owned by City - | RT-4 | 15 NEW CITY | Unverified | |
| 20-18-425-040-0000 | 1904 W 63RD ST | Owned by City - | RS-3 | 15 WEST ENGLEWOOD | Verified | 10/1/1982 - |
| 20-18-426-039-0000 | 1846 W 63RD ST | Owned by City - | RS-3 | 15 WEST ENGLEWOOD | Verified | 2/5/2002 - |
| 20-18-428-034-0000 | 1750 W 63RD ST | Owned by City - | RS-3 | 15 WEST ENGLEWOOD | Unverified | - |
| 20-18-430-034-0000 | 1644 W 63RD ST | Owned by City - | RS-3 | 15 WEST ENGLEWOOD | Unverified | - |
| 20-18-425-017-0000 | 6243 S WINCHESTER AVE | Owned by City - | RS-3 | 15 WEST ENGLEWOOD | Unverified | _ |
| 20-18-426-036-0000 | 1852 W 63RD ST | Owned by City - | RS-3 | 15 WEST ENGLEWOOD | Unverified | _ |
| 20-19-204-027-0000 | 6324 S HERMITAGE AVE | Owned by City - | RS-3 | 15 WEST ENGLEWOOD | Verified | 11/21/2005 - |
| 20-18-402-040-0000 | 5942 S HONORE ST | Owned by City - | RS-3 | 15 WEST ENGLEWOOD | Unverified | |
| 20-07-111-019-0000 | 4847 S SEELEY AVE | Owned by City - | RS-3 | 15 NEW CITY | Unverified | - |
| 20-18-110-019-0000 | 5606 S HOYNE AVE | Owned by City - | RS-3 | 15 WEST ENGLEWOOD | Verified | 12/10/2010 - |
| 20-19-206-031-0000 | 6326 S MARSHFIELD AVE | Owned by City - | RS-3 | 15 WEST ENGLEWOOD | Verified | 5/19/1994 - |
| 20-18-429-032-0000 | 6236 S PAULINA ST | Owned by City - | RS-3 | 15 WEST ENGLEWOOD | Verified | 7/13/2010 - |
| 20-18-217-038-0000 | 5750 S WOLCOTT AVE | Owned by City - | RS-3 | 15 WEST ENGLEWOOD | Unverified | |
| 20-18-406-018-0000 | 5933 S PAULINA ST | Owned by City - | RS-3 | 15 WEST ENGLEWOOD | Unverified | - |
| 20-18-229-010-0000 | 5502 S PAULINA ST | Owned by City - | RT-4 | 15 WEST ENGLEWOOD | Unverified | - |
| 20-18-403-033-0000 | 5930 S WOOD ST | Owned by City - | RS-3 | 15 WEST ENGLEWOOD | Unverified | - |
| 20-18-424-032-0000 | 1948 W 63RD ST | Owned by City - | RS-3 | 15 WEST ENGLEWOOD | Unverified | - |
| 20-18-427-038-0000 | 1818 W 63RD ST | Owned by City - | RS-3 | 15 WEST ENGLEWOOD | Unverified | |
| 20-18-427-039-0000 | 1816 W 63RD ST | Owned by City - | RS-3 | 15 WEST ENGLEWOOD | Unverified | - |
| 20-19-218-011-0000 | 6533 S WOLCOTT AVE | Owned by City - | RS-3 | 15 WEST ENGLEWOOD | Unverified | |
| 19-01-419-032-0000 | 4526 S ROCKWELL ST | Owned by City - | RS-3 | 15 BRIGHTON PARK | Verified | 9/15/1995 - |
| 20-19-200-020-0000 | 6353 S DAMEN AVE | Owned by City - | RS-3 | 15 WEST ENGLEWOOD | Verified | 7/27/2010 - |
| 20-19-227-011-0000 | 6633 S HONORE ST | Owned by City - | RS-3 | 15 WEST ENGLEWOOD | Verified | 4/25/2002 - |
| 20-19-208-048-0000 | 1949 W 64TH ST | Owned by City - | RS-3 | 15 WEST ENGLEWOOD | Verified | 8/17/2007 - |
| 20-18-409-012-0000 | 6029 S WINCHESTER AVE | Owned by City - | RS-3 | 15 WEST ENGLEWOOD | Verified | 7/24/1978 - |
| 20-18-411-015-0000 | 6037 S HONORE ST | Owned by City - | RS-3 | 15 WEST ENGLEWOOD | Unverified | |
| 20-18-418-018-0000 | 6141 S WOLCOTT AVE | Owned by City - | RS-3 | 15 WEST ENGLEWOOD | Unverified | _ |
| 20-18-430-035-0000 | 1638 W 63RD ST | Owned by City - | RS-3 | 15 WEST ENGLEWOOD | Unverified | _ |
| 20-18-427-042-0000 | 1810 W 63RD ST | Owned by City - | RS-3 | 15 WEST ENGLEWOOD | Unverified | _ |
| 20-19-201-010-0000 | 1901 W 63RD ST | Owned by City - | RS-3 | 15 WEST ENGLEWOOD | Verified | 2/26/2002 - |
| 20-19-218-015-0000 | 6545 S WOLCOTT AVE | Owned by City - | RS-3 | 15 WEST ENGLEWOOD | Unverified | |
| 20-19-202-019-0000 | 6339 S WOLCOTT AVE | Owned by City - | RS-3 | 15 WEST ENGLEWOOD | Unverified | _ |
| 20-18-409-014-0000 | 6033 S WINCHESTER AVE | Owned by City - | RS-3 | 15 WEST ENGLEWOOD | Partially Verified | _ |
| 20-18-414-035-0000 | 1654 W 61ST ST | Owned by City - | RS-3 | 15 WEST ENGLEWOOD | Partially Verified | _ |
| 20-18-424-028-0000 | 6242 S WINCHESTER AVE | Owned by City - | RS-3 | 15 WEST ENGLEWOOD | Partially Verified | - |
| | | .,, | - | | , | |
| | | | | | | |

| 20-19-202-035-0000 | 6346 S HONORE ST | Owned by City | - | RS-3 | 15 WEST ENGLEWOOD | Unverified | - | - |
|-----------------------------------------------------------------------------------------------------------------------------------------------------------------------------------------------|----------------------------------------------------------------------------------------------------------------------------------------------------------------------------------------------------------------------------------------|-----------------------------------------------------------------------------------------------------------------------------------------------------------------------------------------------------------------------------------------------|---------------------------------|--------------------------------------------------------------------------------------|-------------------------------------------------------------------------------------------------------------------------------------------------------------------------------------------------------------------------------------------------------------|--------------------------------------------------------------------------------------------------------------------------------------------------------|---------------------------------------|---|
| 20-18-112-019-0000 | 5604 S DAMEN AVE | Owned by City | - | RS-3 | 15 WEST ENGLEWOOD | Unverified | - | - |
| 20-18-212-034-0000 | 5628 S HERMITAGE AVE | Owned by City | - | RS-3 | 15 WEST ENGLEWOOD | Unverified | - | - |
| 20-18-425-029-0000 | 6228 S WOLCOTT AVE | | - | RS-3 | 15 WEST ENGLEWOOD | Unverified | - | - |
| 20-19-208-036-0000 | 6436 S WINCHESTER AVE | | _ | RS-3 | 15 WEST ENGLEWOOD | Unverified | _ | _ |
| 20-18-428-026-0000 | 6232 S HERMITAGE AVE | | _ | RS-3 | 15 WEST ENGLEWOOD | Unverified | | |
| | | | - | | | | - | - |
| 20-19-218-007-0000 | 6519 S WOLCOTT AVE | Owned by City | - | RS-3 | 15 WEST ENGLEWOOD | Unverified | - | - |
| 20-19-222-015-0000 | 6543 S PAULINA ST | Owned by City | - | RS-3 | 15 WEST ENGLEWOOD | Unverified | - | - |
| 20-18-213-014-0000 | 5631 S HERMITAGE AVE | Owned by City | - | RS-3 | 15 WEST ENGLEWOOD | Partially Verified | - | - |
| 20-19-201-012-0000 | 6319 S WINCHESTER AVE | Owned by City | - | RS-3 | 15 WEST ENGLEWOOD | Unverified | - | - |
| 20-18-212-015-0000 | 5639 S WOOD ST | Owned by City | - | RS-3 | 15 WEST ENGLEWOOD | Unverified | - | - |
| 20-19-206-038-0000 | 6344 S MARSHFIELD AVE | Owned by City | - | RS-3 | 15 WEST ENGLEWOOD | Unverified | - | - |
| 20-18-418-038-0000 | 6134 S HONORE ST | Owned by City | - | RS-3 | 15 WEST ENGLEWOOD | Partially Verified | - | _ |
| 20-18-427-013-0000 | 6233 S HONORE ST | | _ | RS-3 | 15 WEST ENGLEWOOD | Unverified | _ | _ |
| 20-19-202-002-0000 | 1855 W 63RD ST | Owned by City | _ | RS-3 | 15 WEST ENGLEWOOD | Unverified | _ | _ |
| 20-19-212-016-0000 | | | | | | Unverified | | |
| | 6449 S WOOD ST | Owned by City | - | RS-3 | 15 WEST ENGLEWOOD | | - | - |
| 20-18-411-012-0000 | 6031 S HONORE ST | Owned by City | - | RS-3 | 15 WEST ENGLEWOOD | Unverified | - | - |
| 20-18-411-009-0000 | 6023 S HONORE ST | | - | RS-3 | 15 WEST ENGLEWOOD | Partially Verified | - | - |
| 20-18-424-033-0000 | 1946 W 63RD ST | Owned by City | - | RS-3 | 15 WEST ENGLEWOOD | Partially Verified | - | - |
| 20-18-419-026-0000 | 6108 S WOOD ST | Owned by City | - | RS-3 | 15 WEST ENGLEWOOD | Unverified | - | - |
| 20-19-206-003-0000 | 1649 W 63RD ST | Owned by City | - | RS-3 | 15 WEST ENGLEWOOD | Partially Verified | - | - |
| 20-19-221-013-0000 | 6539 S HERMITAGE AVE | Owned by City | - | RS-3 | 15 WEST ENGLEWOOD | Unverified | - | - |
| 20-18-112-021-0000 | 5610 S DAMEN AVE | Owned by City | - | RS-3 | 15 WEST ENGLEWOOD | Unverified | - | _ |
| 20-18-420-044-0000 | 6150 S HERMITAGE AVE | Owned by City | _ | RS-3 | 15 WEST ENGLEWOOD | Partially Verified | - | |
| 20-18-112-031-0000 | 5636 S DAMEN AVE | Owned by City | _ | RS-3 | 15 WEST ENGLEWOOD | Unverified | _ | _ |
| 20-18-405-020-0000 | 5941 S HERMITAGE AVE | Owned by City | | RS-3 | 15 WEST ENGLEWOOD | Unverified | | |
| | | | - | | | | - | - |
| 20-18-410-027-0000 | 6008 S HONORE ST | | - | RS-3 | 15 WEST ENGLEWOOD | Partially Verified | - | - |
| 20-19-209-004-0000 | 6409 S WINCHESTER AVE | Owned by City | - | RS-3 | 15 WEST ENGLEWOOD | Partially Verified | - | - |
| 20-18-221-017-0000 | 5741 S HERMITAGE AVE | Owned by City | - | RS-3 | 15 WEST ENGLEWOOD | Partially Verified | - | - |
| 20-18-429-004-0000 | 6209 S HERMITAGE AVE | Owned by City | - | RS-3 | 15 WEST ENGLEWOOD | Unverified | - | - |
| 20-18-404-012-0000 | 5919 S WOOD ST | Owned by City | - | RS-3 | 15 WEST ENGLEWOOD | Unverified | - | - |
| 20-18-430-029-0000 | 6234 S MARSHFIELD AVE | Owned by City | - | RS-3 | 15 WEST ENGLEWOOD | Partially Verified | - | - |
| 20-18-200-012-0000 | 5529 S DAMEN AVE | Owned by City | - | B1-1 | 15 WEST ENGLEWOOD | Partially Verified | - | _ |
| 20-18-217-024-0000 | 5710 S WOLCOTT AVE | | _ | RS-3 | 15 WEST ENGLEWOOD | Unverified | _ | _ |
| 20-19-206-006-0000 | | | _ | RS-3 | 15 WEST ENGLEWOOD | Unverified | | |
| | 1645 W 63RD ST | | - | | 15 WEST ENGLEWOOD | | - | - |
| 20-19-202-001-0000 | 1857 W 63RD ST | Owned by City | - | RS-3 | | Unverified | - | - |
| 20-18-419-037-0000 | 6136 S WOOD ST | Owned by City | - | RS-3 | 15 WEST ENGLEWOOD | Unverified | - | - |
| 20-18-116-035-0000 | 5754 S HOYNE AVE | Owned by City | - | RS-3 | 15 WEST ENGLEWOOD | Unverified | - | - |
| 20-18-403-007-0000 | 1811 W 59TH ST | Owned by City | - | RS-3 | 15 WEST ENGLEWOOD | Unverified | - | - |
| 20-19-227-020-0000 | 6600 S WOOD ST | Owned by City | - | RS-3 | 15 WEST ENGLEWOOD | Partially Verified | - | - |
| 20-19-201-033-0000 | 6340 S WOLCOTT AVE | Owned by City | - | RS-3 | 15 WEST ENGLEWOOD | Unverified | - | - |
| 20-19-203-002-0000 | 1819 W 63RD ST | Owned by City | - | RS-3 | 15 WEST ENGLEWOOD | Unverified | - | - |
| 20-19-202-005-0000 | 1845 W 63RD ST | | _ | RS-3 | 15 WEST ENGLEWOOD | Unverified | = | _ |
| 20-19-204-031-0000 | 6332 S HERMITAGE AVE | Owned by City | _ | RS-3 | 15 WEST ENGLEWOOD | Partially Verified | _ | _ |
| 20-18-229-011-0000 | 5804 S PAULINA ST | | | RS-3 | 15 WEST ENGLEWOOD | Unverified | | |
| | | Owned by City | - | | | | - | - |
| 20-19-202-004-0000 | 1849 W 63RD ST | Owned by City | - | RS-3 | 15 WEST ENGLEWOOD | Unverified | - | - |
| 20-18-418-002-0000 | 6103 S WOLCOTT AVE | | - | RS-3 | 15 WEST ENGLEWOOD | Partially Verified | - | - |
| 20-18-422-004-0000 | 6109 S PAULINA ST | Owned by City | - | RS-3 | 15 WEST ENGLEWOOD | Partially Verified | - | - |
| 20-19-204-012-0000 | 6331 S WOOD ST | Owned by City | - | RS-3 | 15 WEST ENGLEWOOD | Unverified | - | - |
| 20-18-427-006-0000 | 6213 S HONORE ST | Owned by City | - | RS-3 | 15 WEST ENGLEWOOD | Partially Verified | - | - |
| 20-19-212-026-0000 | 6418 S HERMITAGE AVE | Owned by City | - | RS-3 | 15 WEST ENGLEWOOD | Partially Verified | - | - |
| 20-19-223-033-0000 | 6532 S ASHLAND AVE | Owned by City | _ | C1-2 | 15 WEST ENGLEWOOD | Partially Verified | = | _ |
| 20-18-404-001-0000 | 1757 W 59TH ST | Owned by City | _ | RS-3 | 15 WEST ENGLEWOOD | Unverified | _ | _ |
| 20-18-411-014-0000 | 6035 S HONORE ST | | _ | RS-3 | 15 WEST ENGLEWOOD | Unverified | | |
| | | | - | RS-3 | | | - | - |
| 20-18-428-036-0000 | 1744 W 63RD ST | Owned by City | - | | 15 WEST ENGLEWOOD | Partially Verified | - | - |
| 20-19-206-023-0000 | 6349 S PAULINA ST | | - | RS-3 | 15 WEST ENGLEWOOD | Partially Verified | - | - |
| 20-18-426-015-0000 | 6239 S WOLCOTT AVE | Owned by City | - | RS-3 | 15 WEST ENGLEWOOD | Unverified | - | - |
| 20-18-422-011-0000 | 6129 S PAULINA ST | Owned by City | - | RS-3 | 15 WEST ENGLEWOOD | Unverified | - | - |
| 20-18-412-006-0000 | 6015 S WOOD ST | Owned by City | - | RS-3 | 15 WEST ENGLEWOOD | Unverified | - | - |
| 20-18-428-030-0000 | 6240 S HERMITAGE AVE | Owned by City | - | RS-3 | 15 WEST ENGLEWOOD | Unverified | - | - |
| 20-19-211-024-0000 | 6404 S WOOD ST | Owned by City | - | RS-3 | 15 WEST ENGLEWOOD | Unverified | - | _ |
| 20-19-227-004-0000 | 6613 S HONORE ST | Owned by City | _ | RS-3 | 15 WEST ENGLEWOOD | Unverified | = | _ |
| 20-18-430-021-0000 | 6224 S MARSHFIELD AVE | Owned by City | _ | RS-3 | 15 WEST ENGLEWOOD | Partially Verified | _ | _ |
| | | | | RS-3 | 15 WEST ENGLEWOOD | | | |
| 20-19-205-012-0000 | 6323 S HERMITAGE AVE | Owned by City | - | | | Partially Verified | - | - |
| 20-18-412-036-0000 | 6042 S HERMITAGE AVE | Owned by City | - | RS-3 | 15 WEST ENGLEWOOD | Partially Verified | - | - |
| 20-18-429-036-0000 | 1724 W 63RD ST | Owned by City | - | RS-3 | 15 WEST ENGLEWOOD | Partially Verified | - | - |
| 20-18-419-012-0000 | 6129 S HONORE ST | Owned by City | - | RS-3 | 15 WEST ENGLEWOOD | Unverified | - | - |
| 20-19-211-035-0000 | 6432 S WOOD ST | Owned by City | - | RS-3 | 15 WEST ENGLEWOOD | Unverified | - | - |
| 20-18-405-008-0000 | 1707 W 59TH ST | Owned by City | - | RS-3 | 15 WEST ENGLEWOOD | Partially Verified | - | - |
| 20-18-404-028-0000 | 5957 S WOOD ST | Owned by City | - | RS-3 | 15 WEST ENGLEWOOD | Unverified | - | - |
| 20-19-231-034-0000 | 6600 S ASHLAND AVE | Owned by City | - | C1-2 | 15 WEST ENGLEWOOD | Unverified | - | _ |
| 20-19-202-003-0000 | 1851 W 63RD ST | | - | RS-3 | 15 WEST ENGLEWOOD | Unverified | _ | _ |
| 20-07-304-043-0000 | 2326 W 52ND ST | Owned by City | _ | C1-2 | 15 GAGE PARK | Unverified | - | _ |
| 20-18-221-028-0000 | 5708 S PAULINA ST | Owned by City | _ | RS-3 | 15 WEST ENGLEWOOD | Partially Verified | _ | _ |
| | | | | | | | | |
| 20-19-217-029-0000 | 6522 S WOLCOTT AVE | Owned by City | - | RS-3 | 15 WEST ENGLEWOOD | Unverified | - | - |
| 20-18-423-009-0000 | 6123 S MARSHFIELD AVE | Owned by City | - | RS-3 | 15 WEST ENGLEWOOD | Unverified | - | - |
| 20-07-117-033-0000 | 4936 S SEELEY AVE | | - | RS-3 | 15 NEW CITY | Unverified | - | - |
| 20-18-420-004-0000 | 6109 S WOOD ST | Owned by City | - | RS-3 | 15 WEST ENGLEWOOD | Unverified | - | - |
| 20-19-203-032-0000 | 6336 S WOOD ST | Owned by City | - | RS-3 | 15 WEST ENGLEWOOD | Partially Verified | - | - |
| 20-18-106-037-0000 | 2013 W GARFIELD BLVD | Owned by City | - | B3-2 | 15 WEST ENGLEWOOD | Unverified | - | - |
| 20-18-407-013-0000 | 5937 S MARSHFIELD AVE | Owned by City | - | RS-3 | 15 WEST ENGLEWOOD | Partially Verified | - | _ |
| 20-19-231-001-0000 | 6601 S MARSHFIELD AVE | Owned by City | _ | RS-3 | 15 WEST ENGLEWOOD | Unverified | _ | _ |
| 20-18-208-019-0000 | | | | B1-1 | 15 WEST ENGLEWOOD | Unverified | | _ |
| | 5655 S DAMEN AVE | Owned by City | | | 15 WEST ENGLEWOOD 15 WEST ENGLEWOOD | Unverified | | - |
| 20-18-112-017-0000 | 5600 S DAMEN AVE | Owned by City | - | RS-3 | | | - | - |
| 20-19-229-032-0000 | 6634 S PAULINA ST | | - | RS-3 | 15 WEST ENGLEWOOD | Unverified | - | - |
| 20-18-411-013-0000 | | Owned by City | - | RS-3 | 15 WEST ENGLEWOOD | Unverified | - | - |
| 20-19-203-003-0000 | 6033 S HONORE ST | | - | RS-3 | 15 WEST ENGLEWOOD | Unverified | - | - |
| | 1817 W 63RD ST | Owned by City | | RS-3 | | Partially Verified | - | _ |
| 20-18-212-030-0000 | | Owned by City Owned by City | - | N3-3 | 15 WEST ENGLEWOOD | | | |
| 20-18-212-030-0000 20-19-215-023-0000 | 1817 W 63RD ST | | - | C1-2 | 15 WEST ENGLEWOOD 15 WEST ENGLEWOOD | Partially Verified | - | - |
| 20-19-215-023-0000 | 1817 W 63RD ST 5620 S HERMITAGE AVE 6402 S ASHLAND AVE | Owned by City Owned by City | - | C1-2 | 15 WEST ENGLEWOOD | | - | - |
| 20-19-215-023-0000 20-19-211-036-0000 | 1817 W 63RD ST 5620 S HERMITAGE AVE 6402 S ASHLAND AVE 6434 S WOOD ST | Owned by City Owned by City Owned by City | - | C1-2 RS-3 | 15 WEST ENGLEWOOD 15 WEST ENGLEWOOD | Unverified | - | - |
| 20-19-215-023-0000 20-19-211-036-0000 20-19-231-025-0000 | 1817 W 63RD ST 5620 S HERMITAGE AVE 6402 S ASHLAND AVE 6434 S WOOD ST 6610 S ASHLAND AVE | Owned by City Owned by City Owned by City Owned by City | - - - | C1-2 RS-3 C1-2 | 15 WEST ENGLEWOOD 15 WEST ENGLEWOOD 15 WEST ENGLEWOOD | Unverified Unverified | - - - | - |
| 20-19-215-023-0000 20-19-211-036-0000 20-19-231-025-0000 20-19-415-040-0000 | 1817 W 63RD ST 5620 S HERMITAGE AVE 6402 S ASHLAND AVE 6434 S WOOD ST 6610 S ASHLAND AVE 6444 S ASHLAND AVE | Owned by City Owned by City Owned by City Owned by City Owned by City | - - - | C1-2 RS-3 C1-2 C1-2 | 15 WEST ENGLEWOOD 15 WEST ENGLEWOOD 15 WEST ENGLEWOOD 15 WEST ENGLEWOOD | Unverified Unverified Partially Verified | - | |
| 20-19-215-023-0000 20-19-211-036-0000 20-19-231-025-0000 20-19-415-040-0000 20-18-217-034-0000 | 1817 W 63RD ST 5620 S HERMITAGE AVE 6402 S ASHLAND AVE 6434 S WOOD ST 6610 S ASHLAND AVE 6444 S ASHLAND AVE 5738 S WOLCOTT AVE | Owned by City Owned by City Owned by City Owned by City Owned by City Owned by City | - - - - | C1-2 RS-3 C1-2 C1-2 RS-3 | 15 WEST ENGLEWOOD | Unverified Unverified Partially Verified Unverified | - - - - | - |
| 20-19-215-023-0000 20-19-211-036-0000 20-19-231-025-0000 20-19-415-040-0000 20-18-217-034-0000 20-18-413-040-0000 | 1817 W 63RD ST 5620 S HERMITAGE AVE 6402 S ASHLAND AVE 6434 S WOOD ST 6610 S ASHLAND AVE 6444 S ASHLAND AVE 5738 S WOLCOTT AVE 1716 W 61ST ST | Owned by City Owned by City Owned by City Owned by City Owned by City Owned by City Owned by City | - - - - | C1-2 RS-3 C1-2 C1-2 RS-3 RS-3 | 15 WEST ENGLEWOOD | Unverified Unverified Partially Verified Unverified Unverified | | |
| 20-19-215-023-0000 20-19-211-036-0000 20-19-210-025-0000 20-19-415-040-0000 20-18-217-034-0000 20-18-413-040-0000 20-19-226-031-0000 | 1817 W 63RD ST 5620 S HERMITAGE AVE 6402 S ASHLAND AVE 6434 S WOOD ST 6610 S ASHLAND AVE 6444 S ASHLAND AVE 6444 S ASHLAND AVE 5738 S WOLCOTT AVE 1716 W 61ST ST 6640 S HONORE ST | Owned by City Owned by City | - - - - - | C1-2 RS-3 C1-2 C1-2 RS-3 RS-3 | 15 WEST ENGLEWOOD | Unverified Unverified Partially Verified Unverified Unverified Unverified | | |
| 20-19-215-023-0000 20-19-211-036-0000 20-19-231-025-0000 20-19-415-040-0000 20-18-217-034-0000 20-18-413-040-0000 20-18-419-008-0000 | 1817 W 63RD ST 5620 S HERMITAGE AVE 6402 S ASHLAND AVE 6434 S WOOD ST 6610 S ASHLAND AVE 6444 S ASHLAND AVE 5738 S WOLCOTT AVE 1716 W 61ST ST 6640 S HONORE ST 6119 S HONORE ST | Owned by City | - - - - - - | C1-2 RS-3 C1-2 C1-2 RS-3 RS-3 RS-3 RS-3 | 15 WEST ENGLEWOOD | Unverified Unverified Partially Verified Unverified Unverified Unverified Partially Verified | · · · · · · · · · · · · · · · · · · · | |
| 20-19-215-023-0000 20-19-211-036-0000 20-19-210-025-0000 20-19-415-040-0000 20-18-217-034-0000 20-18-413-040-0000 20-19-226-031-0000 | 1817 W 63RD ST 5620 S HERMITAGE AVE 6402 S ASHLAND AVE 6434 S WOOD ST 6610 S ASHLAND AVE 6444 S ASHLAND AVE 6444 S ASHLAND AVE 5738 S WOLCOTT AVE 1716 W 61ST ST 6640 S HONORE ST | Owned by City | - - - - - - - | C1-2 RS-3 C1-2 C1-2 RS-3 RS-3 | 15 WEST ENGLEWOOD | Unverified Unverified Partially Verified Unverified Unverified Unverified | | |
| 20-19-215-023-0000 20-19-211-036-0000 20-19-231-025-0000 20-19-415-040-0000 20-18-217-034-0000 20-18-413-040-0000 20-18-419-008-0000 | 1817 W 63RD ST 5620 S HERMITAGE AVE 6402 S ASHLAND AVE 6434 S WOOD ST 6610 S ASHLAND AVE 6444 S ASHLAND AVE 5738 S WOLCOTT AVE 1716 W 61ST ST 6640 S HONORE ST 6119 S HONORE ST | Owned by City | - - - | C1-2 RS-3 C1-2 C1-2 RS-3 RS-3 RS-3 RS-3 | 15 WEST ENGLEWOOD | Unverified Unverified Partially Verified Unverified Unverified Unverified Partially Verified | | |
| 20-19-215-023-0000 20-19-211-036-0000 20-19-231-025-0000 20-19-415-040-0000 20-18-217-034-0000 20-18-413-040-0000 20-19-226-031-0000 20-19-203-006-0000 | 1817 W 63RD ST 5620 S HERMITAGE AVE 6402 S ASHLAND AVE 6434 S WOOD ST 6610 S ASHLAND AVE 6444 S ASHLAND AVE 5738 S WOLCOTT AVE 1716 W 61ST ST 6640 S HONORE ST 6119 S HONORE ST 1809 W 63RD ST | Owned by City Owned by City | - - - | C1-2 RS-3 C1-2 C1-2 RS-3 RS-3 RS-3 RS-3 RS-3 | 15 WEST ENGLEWOOD | Unverified Unverified Partially Verified Unverified Unverified Unverified Partially Verified Unverified | | |
| 20-19-215-023-0000 20-19-211-035-0000 20-19-211-025-0000 20-19-415-040-0000 20-18-217-034-0000 20-18-213-040-0000 20-19-226-031-0000 20-19-203-006-0000 20-19-203-006-0000 20-19-204-030-0000 | 1817 W 63RD ST 5620 S HERMITAGE AVE 6402 S ASHLAND AVE 6434 S WOOD ST 6610 S ASHLAND AVE 6444 S ASHLAND AVE 6444 S ASHLAND AVE 5738 S WOLCOTT AVE 1716 W 61ST ST 6640 S HONORE ST 6119 S HONORE ST 1809 W 63RD ST 6330 S HERMITAGE AVE | Owned by City | - - - | C1-2 RS-3 C1-2 C1-2 RS-3 RS-3 RS-3 RS-3 RS-3 RS-3 | 15 WEST ENGLEWOOD | Unverified Unverified Partially Verified Unverified Unverified Partially Verified Unverified Unverified Unverified Unverified | | |
| 20-19-215-023-0000 20-19-211-035-0000 20-19-231-025-0000 20-19-415-040-0000 20-18-217-034-0000 20-18-413-040-0000 20-18-419-008-0000 20-19-203-006-0000 20-19-203-006-0000 20-19-204-0000 | 1817 W 63RD ST 5620 S HERMITAGE AVE 6402 S ASHLAND AVE 6434 S WOOD ST 6610 S ASHLAND AVE 6434 S ASHLAND AVE 6444 S ASHLAND AVE 5738 S WOLCOTT AVE 1716 W 61ST ST 6640 S HONORE ST 1809 W 63RD ST 6330 S HERMITAGE AVE 1947 W 63RD ST | Owned by City | - - - | C1-2 RS-3 C1-2 C1-2 RS-3 RS-3 RS-3 RS-3 RS-3 RS-3 RS-3 | 15 WEST ENGLEWOOD | Unverified Unverified Partially Verified Unverified | | |

| 20-18-413-036-0000 | 6042 S PAULINA ST | Owned by City | - | RS-3 | 15 WEST ENGLEWOOD | Unverified | - | - |
|--------------------------------------------------------------------------------------------------------------------------------------------------------------------------------------------------------------------------------------------------------------------------------------------------------------------------------------------------------------------------------------------------------------------------------------------------------------------------------------------------|------------------------------------------------------------------------------------------------------------------------------------------------------------------------------------------------------------------------------------------------------------------------------------------------------------------------------------------------------------------------------------------------------------------------------------------------------------------------------------------------------------------------------------------------------------------------------------------------------------------------------------|---------------------------------------------------------------------------------------------------------------------------------------------------------------------------------------------------------------------------------------------------------------------------------------------------------------------------------------------------------------------------------------------------------------------------------------------------------------------------------------------------------------------------------------------------------------------------------------------------------------------------------------------------------------------|--------------------------------------|--------------------------------------------------------------|-------------------------------------------------------------------------------------------------------------------------------------------------------------------------------------------------------------------------------------------------------------------------------------------------------------------------------------------------------------------------------------------------------------------------------------------------------------------------------------------------------------------------------------------------------------------------------------------------------------------------------------------------------------------------------------------|----------------------------------------------------------------------------------------------------------------------------------------------------------------------------------------------------------------------------------------------------------------------------------------------------------------------------------------------------------------------------------------------------------------------------------------------------------------------|-----------------------|---|
| 20-18-403-037-0000 | 5938 S WOOD ST | Owned by City | - | RS-3 | 15 WEST ENGLEWOOD | Unverified | - | - |
| 20-18-427-025-0000 | 6216 S WOOD ST | Owned by City | - | RS-3 | 15 WEST ENGLEWOOD | Unverified | - | - |
| 20-18-426-046-0000 | 6216 S HONORE ST | Owned by City | - | RS-3 | 15 WEST ENGLEWOOD | Unverified | - | _ |
| 20-18-419-038-0000 | 6138 S WOOD ST | Owned by City | | RS-3 | 15 WEST ENGLEWOOD | Unverified | _ | _ |
| 20-18-403-023-0000 | 5958 S HONORE ST | | _ | RS-3 | 15 WEST ENGLEWOOD | | | |
| | | Owned by City | - | | | Partially Verified | - | - |
| 20-19-203-030-0000 | 6332 S WOOD ST | Owned by City | - | RS-3 | 15 WEST ENGLEWOOD | Unverified | - | - |
| 20-18-404-017-0000 | 5915 S WOOD ST | Owned by City | - | RS-3 | 15 WEST ENGLEWOOD | Partially Verified | - | - |
| 20-18-404-025-0000 | 5957 S WOOD ST | Owned by City | - | RS-3 | 15 WEST ENGLEWOOD | Partially Verified | - | - |
| 20-18-427-024-0000 | 6214 S WOOD ST | Owned by City | - | RS-3 | 15 WEST ENGLEWOOD | Unverified | - | - |
| 20-19-206-048-0000 | 6321 S PAULINA ST | Owned by City | - | RS-3 | 15 WEST ENGLEWOOD | Partially Verified | - | - |
| 20-18-410-012-0000 | 6029 S WOLCOTT AVE | Owned by City | - | RS-3 | 15 WEST ENGLEWOOD | Unverified | - | - |
| 20-18-409-031-0000 | 6016 S WOLCOTT AVE | Owned by City | - | RS-3 | 15 WEST ENGLEWOOD | Unverified | - | _ |
| 20-19-202-006-0000 | 1843 W 63RD ST | Owned by City | _ | RS-3 | 15 WEST ENGLEWOOD | Unverified | _ | _ |
| 20-18-225-036-0000 | 1900 W 59TH ST | Owned by City | _ | M1-1 | 15 WEST ENGLEWOOD | Partially Verified | _ | _ |
| | | | | | | | | |
| 20-18-404-027-0000 | 5955 S WOOD ST | Owned by City | - | RS-3 | 15 WEST ENGLEWOOD | Unverified | - | - |
| 20-19-225-005-0000 | 6611 S WINCHESTER AVE | Owned by City | - | RS-3 | 15 WEST ENGLEWOOD | Partially Verified | - | - |
| 20-18-428-023-0000 | 6222 S HERMITAGE AVE | Owned by City | - | RS-3 | 15 WEST ENGLEWOOD | Unverified | - | - |
| 20-18-405-007-0000 | 1709 W 59TH ST | Owned by City | - | RS-3 | 15 WEST ENGLEWOOD | Partially Verified | - | - |
| 20-19-215-018-0000 | 6443 S MARSHFIELD AVE | Owned by City | - | RS-3 | 15 WEST ENGLEWOOD | Unverified | - | - |
| 20-18-111-039-0000 | 5658 S SEELEY AVE | Owned by City | - | RS-3 | 15 WEST ENGLEWOOD | Unverified | - | - |
| 20-19-223-044-0000 | 6550 S ASHLAND AVE | Owned by City | - | C1-2 | 15 WEST ENGLEWOOD | Unverified | - | - |
| 20-19-212-014-0000 | 6441 S WOOD ST | Owned by City | | RS-3 | 15 WEST ENGLEWOOD | Unverified | _ | _ |
| 20-18-112-022-0000 | 5612 S DAMEN AVE | Owned by City | _ | RS-3 | 15 WEST ENGLEWOOD | Unverified | _ | _ |
| | | | | | | | | |
| 20-19-203-029-0000 | 6328 S WOOD ST | Owned by City | - | RS-3 | 15 WEST ENGLEWOOD | Unverified | - | - |
| 20-18-403-036-0000 | 5936 S WOOD ST | Owned by City | - | RS-3 | 15 WEST ENGLEWOOD | Unverified | - | - |
| 20-18-427-023-0000 | 6212 S WOOD ST | Owned by City | - | RS-3 | 15 WEST ENGLEWOOD | Unverified | - | - |
| 20-18-420-047-0000 | 6156 S HERMITAGE AVE | Owned by City | - | RS-3 | 15 WEST ENGLEWOOD | Unverified | - | - |
| 20-19-203-023-0000 | 6314 S WOOD ST | Owned by City | - | RS-3 | 15 WEST ENGLEWOOD | Unverified | - | - |
| 20-18-413-039-0000 | 1718 W 61ST ST | Owned by City | - | RS-3 | 15 WEST ENGLEWOOD | Partially Verified | - | _ |
| 20-19-200-011-0000 | 6327 S DAMEN AVE | Owned by City | | RS-3 | 15 WEST ENGLEWOOD | Unverified | _ | _ |
| 20-19-225-007-0000 | 6617 S WINCHESTER AVE | Owned by City | _ | RS-3 | 15 WEST ENGLEWOOD | Partially Verified | _ | |
| | | | - | | | | - | - |
| 20-18-227-002-0000 | 1823 W 58TH ST | Owned by City | - | RS-3 | 15 WEST ENGLEWOOD | Unverified | - | - |
| 20-18-422-016-0000 | 6141 S PAULINA ST | Owned by City | - | RS-3 | 15 WEST ENGLEWOOD | Unverified | - | - |
| 20-19-206-013-0000 | 6325 S PAULINA ST | Owned by City | - | RS-3 | 15 WEST ENGLEWOOD | Unverified | - | - |
| 20-18-116-022-0000 | 5714 S HOYNE AVE | Owned by City | - | RS-3 | 15 WEST ENGLEWOOD | Unverified | - | - |
| 20-19-206-026-0000 | 6359 S PAULINA ST | Owned by City | - | RS-3 | 15 WEST ENGLEWOOD | Partially Verified | - | _ |
| 20-19-229-029-0000 | 6624 S PAULINA ST | Owned by City | | RS-3 | 15 WEST ENGLEWOOD | Unverified | _ | _ |
| 20-18-229-003-0000 | 5809 S HERMITAGE AVE | | _ | RS-3 | 15 WEST ENGLEWOOD | Unverified | | |
| | | Owned by City | - | | | | - | - |
| 20-18-200-010-0000 | 5525 S DAMEN AVE | Owned by City | - | B1-1 | 15 WEST ENGLEWOOD | Unverified | - | - |
| 20-18-404-011-0000 | 5729 S WOOD ST | Owned by City | - | RM-5 | 15 WEST ENGLEWOOD | Partially Verified | - | - |
| 20-18-221-026-0000 | 5702 S PAULINA ST | Owned by City | - | RS-3 | 15 WEST ENGLEWOOD | Unverified | - | - |
| 20-18-425-026-0000 | 6222 S WOLCOTT AVE | Owned by City | - | RS-3 | 15 WEST ENGLEWOOD | Unverified | = | - |
| 20-18-428-032-0000 | 1754 W 63RD ST | Owned by City | - | RS-3 | 15 WEST ENGLEWOOD | Partially Verified | - | _ |
| 20-18-426-016-0000 | 6241 S WOLCOTT AVE | Owned by City | | RS-3 | 15 WEST ENGLEWOOD | Partially Verified | _ | _ |
| 20-18-422-020-0000 | 6151 S PAULINA ST | Owned by City | _ | RS-3 | 15 WEST ENGLEWOOD | Unverified | _ | _ |
| | | Owned by City | _ | RS-3 | 15 WEST ENGLEWOOD | Unverified | | |
| 20-18-111-013-0000 20-18-404-013-0000 | 5637 S HOYNE AVE 5921 S WOOD ST | | - | RS-3 | 15 WEST ENGLEWOOD | Unverified | - | - |
| 20-19-206-033-0000 | | Owned by City | - | RS-3 | | Unverified | - | - |
| | 6330 S MARSHFIELD AVE | Owned by City | - | | 15 WEST ENGLEWOOD | | - | - |
| 20-18-429-039-0000 | 1710 W 63RD ST | Owned by City | - | RS-3 | 15 WEST ENGLEWOOD | Unverified | - | - |
| 20-19-212-027-0000 | 6420 S HERMITAGE AVE | Owned by City | - | RS-3 | 15 WEST ENGLEWOOD | Partially Verified | - | - |
| 20-18-425-025-0000 | 6220 S WOLCOTT AVE | Owned by City | - | RS-3 | 15 WEST ENGLEWOOD | Partially Verified | - | - |
| 20-19-203-031-0000 | 6334 S WOOD ST | Owned by City | - | RS-3 | 15 WEST ENGLEWOOD | Unverified | - | - |
| 20-18-427-011-0000 | 6229 S HONORE ST | Owned by City | - | RS-3 | 15 WEST ENGLEWOOD | Unverified | - | - |
| 20-18-412-019-0000 | 6000 S HERMITAGE AVE | Owned by City | - | RS-3 | 15 WEST ENGLEWOOD | Unverified | - | - |
| 20-19-229-030-0000 | 6628 S PAULINA ST | Owned by City | - | RS-3 | 15 WEST ENGLEWOOD | Unverified | - | _ |
| 20-18-403-034-0000 | 5932 S WOOD ST | Owned by City | _ | RS-3 | 15 WEST ENGLEWOOD | Unverified | = | _ |
| 20-18-117-033-0000 | 5744 S SEELEY AVE | Owned by City | | RS-3 | 15 WEST ENGLEWOOD | Unverified | _ | _ |
| 20-18-425-032-0000 | 6242 S WOLCOTT AVE | | _ | RS-3 | 15 WEST ENGLEWOOD | Unverified | | |
| | | Owned by City | | | | | - | - |
| 20-19-203-028-0000 | 6326 S WOOD ST | Owned by City | - | RS-3 | 15 WEST ENGLEWOOD | Unverified | - | - |
| 20-18-427-008-0000 | 6221 S HONORE ST | Owned by City | - | RS-3 | 15 WEST ENGLEWOOD | Unverified | - | - |
| 20-19-205-011-0000 | 6321 S HERMITAGE AVE | Owned by City | - | RS-3 | 15 WEST ENGLEWOOD | Partially Verified | - | - |
| 20-19-215-034-0000 | 6448 S ASHLAND AVE | Owned by City | - | C1-2 | 15 WEST ENGLEWOOD | Unverified | - | - |
| 20-19-231-026-0000 | 6632 S ASHLAND AVE | Owned by City | - | C1-2 | 15 WEST ENGLEWOOD | Unverified | - | - |
| 20-19-212-011-0000 | 6431 S WOOD ST | Owned by City | - | RS-3 | 15 WEST ENGLEWOOD | Unverified | - | _ |
| 20-18-429-005-0000 | 6211 S HERMITAGE AVE | Owned by City | | RS-3 | 15 WEST ENGLEWOOD | Unverified | _ | _ |
| | 6001 S WOLCOTT AVE | | | | | | | |
| 20-18-410-001-0000 | | Owned by City | - | RS-3 | 15 WEST ENGLEWOOD | Partially Verified | - | - |
| 20-19-215-011-0000 | 6427 S MARSHFIELD AVE | Owned by City | - | RS-3 | 15 WEST ENGLEWOOD | Unverified | = | - |
| 20-19-200-007-0000 | 6315 S DAMEN AVE | Owned by City | - | RS-3 | 15 WEST ENGLEWOOD | Unverified | - | - |
| 20-19-230-026-0000 | 6620 S MARSHFIELD AVE | Owned by City | - | RS-3 | 15 WEST ENGLEWOOD | Unverified | - | - |
| 20-19-222-016-0000 | 6545 S PAULINA ST | Owned by City | - | RS-3 | 15 WEST ENGLEWOOD | Unverified | - | - |
| 20-18-426-023-0000 | 6214 S HONORE ST | Owned by City | - | RS-3 | 15 WEST ENGLEWOOD | Partially Verified | - | - |
| 20-18-412-023-0000 | 6010 S HERMITAGE AVE | Owned by City | - | RS-3 | 15 WEST ENGLEWOOD | Unverified | - | _ |
| 20-18-422-021-0000 | 6153 S PAULINA ST | Owned by City | | RS-3 | 15 WEST ENGLEWOOD | Unverified | - | _ |
| 20-18-430-027-0000 | 6240 S MARSHFIELD AVE | Owned by City | _ | RS-3 | 15 WEST ENGLEWOOD | Unverified | - | _ |
| | | | _ | | | Unverified | _ | |
| 20-18-411-010-0000 | | Owned her City | - | | | onvermen | - | - |
| | 6025 S HONORE ST | Owned by City | | RS-3 | 15 WEST ENGLEWOOD | | - | - |
| 20-19-203-001-0000 | 6025 S HONORE ST 1821 W 63RD ST | Owned by City | - | RS-3 | 15 WEST ENGLEWOOD | Unverified | | |
| 20-19-203-001-0000 20-18-112-018-0000 | 6025 S HONORE ST | | - | | | | - | - |
| | 6025 S HONORE ST 1821 W 63RD ST | Owned by City | = = = | RS-3 | 15 WEST ENGLEWOOD | Unverified | - | - |
| 20-18-112-018-0000 | 6025 S HONORE ST 1821 W 63RD ST 5602 S DAMEN AVE | Owned by City Owned by City | - | RS-3 RS-3 | 15 WEST ENGLEWOOD 15 WEST ENGLEWOOD | Unverified Unverified | - | - |
| 20-18-112-018-0000 20-18-410-016-0000 | 6025 S HONORE ST 1821 W 63RD ST 5602 S DAMEN AVE 6043 S WOLCOTT AVE 5944 S MARSHFIELD AVE | Owned by City Owned by City Owned by City Owned by City | - | RS-3 RS-3 RS-3 | 15 WEST ENGLEWOOD 15 WEST ENGLEWOOD 15 WEST ENGLEWOOD 15 WEST ENGLEWOOD | Unverified Unverified Partially Verified | - - - | - |
| 20-18-112-018-0000 20-18-410-016-0000 20-18-406-041-0000 20-18-429-009-0000 | 6025 S HONORE ST 1821 W 63RD ST 5602 S DAMEN AVE 6043 S WOLCOTT AVE 5944 S MARSHFIELD AVE 6223 S HERMITAGE AVE | Owned by City Owned by City Owned by City Owned by City Owned by City | - | RS-3 RS-3 RS-3 RS-3 | 15 WEST ENGLEWOOD 15 WEST ENGLEWOOD 15 WEST ENGLEWOOD 15 WEST ENGLEWOOD 15 WEST ENGLEWOOD | Unverified Unverified Partially Verified Partially Verified Partially Verified | - - - | - |
| 20-18-112-018-0000 20-18-410-016-0000 20-18-406-041-0000 20-18-429-009-0000 20-18-425-031-0000 | 6025 S HONORE ST 1821 W 63RD ST 5602 S DAMEN AVE 6043 S WOLCOTT AVE 5944 S MARSHFIELD AVE 6223 S HERMITAGE AVE 6224 S WOLCOTT AVE | Owned by City Owned by City Owned by City Owned by City Owned by City Owned by City | - | RS-3 RS-3 RS-3 RS-3 RS-3 | 15 WEST ENGLEWOOD | Unverified Unverified Partially Verified Partially Verified Partially Verified Unverified | - - - - | - |
| 20-18-112-018-0000 20-18-410-016-0000 20-18-406-041-0000 20-18-429-009-0000 20-18-425-031-0000 20-19-204-016-0000 | 6025 S HONORE ST 1821 W 63RD ST 5602 S DAMEN AVE 6043 S WOLCOTT AVE 5944 S MARSHFIELD AVE 6223 S HERMITAGE AVE 6224 S WOLCOTT AVE 6339 S WOOD ST | Owned by City | - | RS-3 RS-3 RS-3 RS-3 RS-3 RS-3 | 15 WEST ENGLEWOOD | Unverified Unverified Partially Verified Partially Verified Partially Verified Unverified Unverified | | - |
| 20-18-112-018-0000 20-18-410-016-0000 20-18-406-041-0000 20-18-429-009-0000 20-18-425-031-0000 20-19-204-016-0000 20-19-212-013-0000 | 6025 S HONORE ST 1821 W 63RD ST 5602 S DAMEN AVE 6043 S WOLCOTT AVE 5944 S MARSHFIELD AVE 6223 S HERMITAGE AVE 6234 S WOLCOTT AVE 6339 S WOOD ST 6439 S WOOD ST | Owned by City | - - - - - | RS-3 RS-3 RS-3 RS-3 RS-3 RS-3 RS-3 | 15 WEST ENGLEWOOD | Unverified Unverified Partially Verified Partially Verified Partially Verified Unverified Unverified Unverified Unverified | - - - - - | - |
| 20-18-112-018-0000 20-18-410-016-0000 20-18-406-041-0000 20-18-429-009-0000 20-18-425-031-0000 20-19-204-016-0000 20-19-212-013-0000 20-18-427-022-0000 | 6025 S HONORE ST 1821 W 63RD ST 5602 S DAMEN AVE 6043 S WOLCOTT AVE 5944 S MARSHFIELD AVE 6223 S HERNITAGE AVE 6234 S WOLCOTT AVE 6339 S WOOD ST 6439 S WOOD ST 6208 S WOOD ST | Owned by City Owned by City | - | RS-3 RS-3 RS-3 RS-3 RS-3 RS-3 RS-3 RS-3 | 15 WEST ENGLEWOOD | Unverified Unverified Partially Verified Partially Verified Partially Verified Unverified Unverified Unverified Unverified Partially Verified | | - |
| 20-18-112-018-0000 20-18-410-016-0000 20-18-406-041-0000 20-18-429-009-0000 20-18-429-009-0000 20-19-204-016-0000 20-19-212-013-0000 20-18-427-022-0000 20-18-412-024-0000 | 6025 S HONORE ST 1821 W 63RD ST 5602 S DAMEN AVE 6043 S WOLCOTT AVE 5944 S MARSHFIELD AVE 6223 S HERMITAGE AVE 6234 S WOLCOTT AVE 6339 S WOOD ST 6439 S WOOD ST 6208 S WOOD ST 6014 S HERMITAGE AVE | Owned by City Owned by City | - - - - - | RS-3 RS-3 RS-3 RS-3 RS-3 RS-3 RS-3 RS-3 | 15 WEST ENGLEWOOD | Unverified Unverified Partially Verified Partially Verified Partially Verified Unverified Unverified Unverified Partially Verified Unverified Unverified Partially Verified Unverified | - - - - - | - |
| 20-18-112-018-0000 20-18-410-016-0000 20-18-406-041-0000 20-18-429-009-0000 20-18-425-031-0000 20-19-204-016-0000 20-19-212-013-0000 20-18-427-022-0000 | 6025 S HONORE ST 1821 W 63RD ST 5602 S DAMEN AVE 6043 S WOLCOTT AVE 5944 S MARSHFIELD AVE 6223 S HERNITAGE AVE 6234 S WOLCOTT AVE 6339 S WOOD ST 6439 S WOOD ST 6208 S WOOD ST | Owned by City Owned by City | - - - - - | RS-3 RS-3 RS-3 RS-3 RS-3 RS-3 RS-3 RS-3 | 15 WEST ENGLEWOOD | Unverified Unverified Partially Verified Partially Verified Partially Verified Unverified Unverified Unverified Unverified Partially Verified | - - - - - | - |
| 20-18-112-018-0000 20-18-410-016-0000 20-18-406-041-0000 20-18-429-009-0000 20-18-429-009-0000 20-19-204-016-0000 20-19-212-013-0000 20-18-427-022-0000 20-18-412-024-0000 | 6025 S HONORE ST 1821 W 63RD ST 5602 S DAMEN AVE 6043 S WOLCOTT AVE 5944 S MARSHFIELD AVE 6223 S HERMITAGE AVE 6234 S WOLCOTT AVE 6339 S WOOD ST 6439 S WOOD ST 6208 S WOOD ST 6014 S HERMITAGE AVE | Owned by City Owned by City | - - - - - | RS-3 RS-3 RS-3 RS-3 RS-3 RS-3 RS-3 RS-3 | 15 WEST ENGLEWOOD | Unverified Unverified Partially Verified Partially Verified Partially Verified Unverified Unverified Unverified Partially Verified Unverified Unverified Partially Verified Unverified | - - - - - | - |
| 20-18-112-018-0000 20-18-410-016-0000 20-18-406-041-0000 20-18-429-009-0000 20-18-425-031-0000 20-19-204-016-0000 20-19-212-013-0000 20-18-427-022-0000 20-18-412-024-0000 20-18-411-016-0000 | 6025 S HONORE ST 1821 W 63RD ST 5602 S DAMEN AVE 6043 S WOLCOTT AVE 5944 S MARSHFIELD AVE 6223 S HERMITAGE AVE 6234 S WOLCOTT AVE 6339 S WOOD ST 6208 S WOOD ST 6208 S WOOD ST 6014 S HERMITAGE AVE 6014 S HONORE ST | Owned by City Owned by City | - - - - - | RS-3 RS-3 RS-3 RS-3 RS-3 RS-3 RS-3 RS-3 | 15 WEST ENGLEWOOD | Unverified Unverified Partially Verified Partially Verified Unverified Unverified Unverified Unverified Unverified Partially Verified Partially Verified Partially Verified | - - - - - | - |
| 20-18-112-018-0000 20-18-410-016-0000 20-18-406-041-0000 20-18-429-009-0000 20-18-429-009-0000 20-19-204-016-0000 20-19-212-013-0000 20-18-412-024-0000 20-18-411-016-0000 20-18-412-022-0000 20-18-412-022-0000 20-19-225-010-0000 | 6025 S HONORE ST 1821 W 63RD ST 5602 S DAMEN AVE 6043 S WOLCOTT AVE 5944 S MARSHFIELD AVE 6223 S HERMITAGE AVE 6224 S WOLCOTT AVE 6339 S WOOD ST 6439 S WOOD ST 6014 S HERMITAGE AVE 6041 S HONORE ST 6003 S WOOD ST 6603 S WINORE ST | Owned by City | - - - - - - - - | RS-3 RS-3 RS-3 RS-3 RS-3 RS-3 RS-3 RS-3 | 15 WEST ENGLEWOOD | Unverified Unverified Partially Verified Partially Verified Partially Verified Unverified Unverified Unverified Unverified Unverified Partially Verified Partially Verified Unverified Partially Verified Unverified | - - - - - | - |
| 20-18-112-018-0000 20-18-410-016-0000 20-18-406-041-0000 20-18-429-009-0000 20-18-425-031-0000 20-19-210-016-0000 20-19-212-013-0000 20-18-427-022-0000 20-18-411-016-0000 20-18-411-002-0000 20-18-412-002-0000 20-18-412-002-0000 20-18-420-040-0000 20-18-420-040-0000 | 6025 S HONORE ST 1821 W 63RD ST 5602 S DAMEN AVE 6043 S WOLCOTT AVE 5944 S MARSHFIELD AVE 6223 S HERMITAGE AVE 6234 S WOLCOTT AVE 6339 S WOOD ST 6208 S WOOD ST 6208 S WOOD ST 6014 S HERMITAGE AVE 6041 S HONORE ST 6003 S WOOD ST | Owned by City | - - - - - - - - | RS-3 RS-3 RS-3 RS-3 RS-3 RS-3 RS-3 RS-3 | 15 WEST ENGLEWOOD | Unverified Unverified Partially Verified Partially Verified Partially Verified Unverified Unverified Unverified Unverified Partially Verified Partially Verified Partially Verified Unverified Unverified Unverified Unverified Unverified Unverified | - - - - - | - |
| 20-18-112-018-0000 20-18-410-016-0000 20-18-420-041-0000 20-18-425-031-0000 20-18-425-031-0000 20-19-212-013-0000 20-18-427-022-0000 20-18-412-024-0000 20-18-412-011-016-0000 20-18-412-002-0000 20-18-412-002-0000 20-18-212-018-0000 20-18-212-018-0000 20-18-212-018-0000 | 6025 S HONORE ST 1821 W 63RD ST 5602 S DAMEN AVE 6043 S WOLCOTT AVE 5944 S MARSHFIELD AVE 6223 S HERNITAGE AVE 6234 S WOLCOTT AVE 6399 S WOOD ST 6208 S WOOD ST 6208 S WOOD ST 6014 S HERNITAGE AVE 6031 S HORORE ST 6003 S WOOD ST 6625 S WINCHESTER AVE 6156 S HERNITAGE AVE 5604 S HERNITAGE AVE | Owned by City | - - - - - - - - | RS-3 RS-3 RS-3 RS-3 RS-3 RS-3 RS-3 RS-3 | 15 WEST ENGLEWOOD | Unverified Unverified Partially Verified Partially Verified Partially Verified Unverified | - - - - - | - |
| 20-18-112-018-0000 20-18-410-016-0000 20-18-406-041-0000 20-18-429-009-0000 20-18-429-009-0000 20-19-204-016-0000 20-19-212-013-0000 20-18-427-022-0000 20-18-411-016-0000 20-18-412-022-0000 20-18-412-022-0000 20-18-420-0000 20-18-420-0000 20-18-420-0000 20-18-420-048-0000 20-18-421-024-0000 20-18-421-07-0000 | 6025 S HONORE ST 1821 W 63RD ST 5602 S DAMEN AVE 6043 S WOLCOTT AVE 5944 S MARSHFIELD AVE 6223 S HERMITAGE AVE 6234 S WOLCOTT AVE 6339 S WOOD ST 6439 S WOOD ST 6014 S HERMITAGE AVE 6041 S HONORE ST 6003 S WOOD ST 6625 S WINCHESTER AVE 6156 S HERMITAGE AVE 6045 S HERMITAGE AVE 6045 S HERMITAGE AVE 6045 S HERMITAGE AVE | Owned by City | | RS-3 RS-3 RS-3 RS-3 RS-3 RS-3 RS-3 RS-3 | 15 WEST ENGLEWOOD | Unverified Unverified Partially Verified Partially Verified Partially Verified Unverified | - - - - - | - |
| 20-18-112-018-0000 20-18-410-016-0000 20-18-420-041-0000 20-18-425-031-0000 20-18-425-031-0000 20-19-204-016-0000 20-19-212-013-0000 20-18-427-022-0000 20-18-411-016-0000 20-18-412-002-0000 20-18-412-002-0000 20-18-412-002-0000 20-18-212-024-0000 20-18-212-024-0000 20-18-212-024-0000 20-18-212-024-0000 20-18-212-024-0000 20-18-212-024-0000 | 6025 S HONORE ST 1821 W 63RD ST 5602 S DAMEN AVE 6043 S WOLCOTT AVE 5944 S MARSHFIELD AVE 6223 S HERMITAGE AVE 6223 S HERMITAGE AVE 6239 S WOOD ST 6208 S WOOD ST 6208 S WOOD ST 6014 S HERMITAGE AVE 6041 S HONORE ST 6003 S WOOD ST 625 S WINCHESTER AVE 6156 S HERMITAGE AVE 5645 S HERMITAGE AVE 5645 S HERMITAGE AVE 5645 S HERMITAGE AVE 5645 S HONORE ST 1712 W 63RD ST | Owned by City | - - - - - - - - | RS-3 RS-3 RS-3 RS-3 RS-3 RS-3 RS-3 RS-3 | 15 WEST ENGLEWOOD | Unverified Unverified Partially Verified Partially Verified Partially Verified Unverified Unverified Unverified Unverified Partially Verified Partially Verified Partially Verified Unverified Unverified Unverified Unverified Unverified Unverified Unverified Unverified Unverified | | - |
| 20-18-112-018-0000 20-18-410-016-0000 20-18-420-041-0000 20-18-425-031-0000 20-18-425-031-0000 20-19-212-013-0000 20-18-427-022-0000 20-18-412-024-0000 20-18-412-012-0000 20-18-412-012-0000 20-18-412-012-0000 20-18-412-012-0000 20-18-412-012-0000 20-18-412-012-0000 20-18-412-012-0000 20-18-412-012-0000 20-18-412-012-0000 20-18-412-012-0000 20-18-412-012-0000 20-18-412-012-0000 20-18-412-012-0000 20-18-412-012-0000 20-18-412-012-0000 | 6025 S HONORE ST 1821 W 63RD ST 5602 S DAMEN AVE 6043 S WOLCOTT AVE 5944 S MARSHFIELD AVE 6223 S HERNITAGE AVE 6234 S WOLCOTT AVE 6399 S WOOD ST 6208 S WOOD ST 6208 S WOOD ST 6014 S HERNITAGE AVE 6031 S HORORE ST 6003 S WOOD ST 6625 S WINCHESTER AVE 6156 S HERNITAGE AVE 5604 S HERNITAGE AVE 5604 S HERNITAGE AVE 5156 S HERNITAGE AVE 51712 W 63RD ST 6037 S HERNITAGE AVE | Owned by City | | RS-3 RS-3 RS-3 RS-3 RS-3 RS-3 RS-3 RS-3 | 15 WEST ENGLEWOOD | Unverified Unverified Partially Verified Partially Verified Partially Verified Unverified | - - - - - | - |
| 20-18-112-018-0000 20-18-410-016-0000 20-18-406-041-0000 20-18-426-041-0000 20-18-429-009-0000 20-18-429-031-0000 20-19-212-013-0000 20-19-212-013-0000 20-18-412-022-0000 20-18-412-022-0000 20-18-412-022-0000 20-18-412-024-0000 20-18-429-048-0000 20-18-429-048-0000 20-18-429-038-0000 20-18-429-038-0000 20-18-431-016-0000 20-18-439-016-0000 | 6025 S HONORE ST 1821 W 63RD ST 5602 S DAMEN AVE 6043 S WOLCOTT AVE 5944 S MARSHFIELD AVE 6223 S HERMITAGE AVE 6234 S WOOD ST 6439 S WOOD ST 6208 S WOOD ST 6014 S HERMITAGE AVE 6041 S HONORE ST 6003 S WOOD ST 6025 S WINCHESTER AVE 6156 S HERMITAGE AVE 6045 HERMITAGE AVE 6045 HERMITAGE AVE 6045 HERMITAGE AVE 6037 S HERMITAGE AVE 6037 S HERMITAGE AVE | Owned by City | | RS-3 RS-3 RS-3 RS-3 RS-3 RS-3 RS-3 RS-3 | 15 WEST ENGLEWOOD | Unverified Unverified Partially Verified Partially Verified Partially Verified Unverified Partially Verified Partially Verified | | - |
| 20-18-112-018-0000 20-18-410-016-0000 20-18-420-041-0000 20-18-425-031-0000 20-18-425-031-0000 20-19-204-016-0000 20-19-212-013-0000 20-18-427-022-0000 20-18-417-024-0000 20-18-411-016-0000 20-18-412-002-0000 20-18-212-024-0000 20-18-212-024-0000 20-18-212-024-0000 20-18-213-016-0000 20-18-213-016-0000 20-18-413-016-0000 20-18-413-016-0000 20-18-413-016-0000 20-18-413-016-0000 20-18-413-016-0000 | 6025 S HONORE ST 1821 W 63RD ST 5602 S DAMEN AVE 6043 S WOLCOTT AVE 5944 S MARSHFIELD AVE 6223 S HERNITIAGE AVE 6234 S WOLCOTT AVE 6339 S WOOD ST 6208 S WOOD ST 6208 S WOOD ST 6004 S HERNITIAGE AVE 6004 S HONORE ST 6003 S WOOD ST 6155 S HERNITIAGE AVE 6156 S HERNITIAGE AVE 6165 S HERNITIAGE AVE 6003 S WOOD ST 6208 S WINCHESTER AVE 61605 S HERNITIAGE AVE 6003 S WINCHESTER AVE 6033 S WINCHESTER AVE 6326 S HERNITIAGE AVE | Owned by City | | RS-3 RS-3 RS-3 RS-3 RS-3 RS-3 RS-3 RS-3 | 15 WEST ENGLEWOOD | Unverified Unverified Partially Verified Partially Verified Partially Verified Unverified Unverified Unverified Unverified Unverified Partially Verified Partially Verified Partially Verified Unverified | | - |
| 20-18-112-018-0000 20-18-410-016-0000 20-18-420-041-0000 20-18-425-031-0000 20-18-425-031-0000 20-19-212-013-0000 20-19-212-013-0000 20-18-412-024-0000 20-18-412-024-0000 20-18-412-012-0000 20-18-412-002-0000 20-18-225-010-0000 20-18-225-010-0000 20-18-212-024-0000 20-18-212-024-0000 20-18-412-002-0000 20-18-412-002-0000 20-18-413-016-0000 20-18-413-016-0000 20-18-409-010-00000 20-19-212-037-00000 20-19-212-037-00000 | 6025 S HONORE ST 1821 W 63RD ST 5602 S DAMEN AVE 6043 S WOLCOTT AVE 5944 S MARSHFIELD AVE 6223 S HERNITAGE AVE 6234 S WOLCOTT AVE 6399 S WOOD ST 6208 S WOOD ST 6208 S WOOD ST 6014 S HERNITAGE AVE 6031 S HORORE ST 6003 S WOOD ST 6625 S WINCHESTER AVE 6156 S HERNITAGE AVE 5604 S HERNITAGE AVE 6219 S HONORE ST 1121 W 63RD ST 6037 S HERNITAGE AVE 6032 S WINCHESTER AVE 6239 S HORORE ST 6037 S HERNITAGE AVE 6032 S WINCHESTER AVE 6033 S WINCHESTER AVE 6032 S HERNITAGE AVE | Owned by City | | RS-3 RS-3 RS-3 RS-3 RS-3 RS-3 RS-3 RS-3 | 15 WEST ENGLEWOOD | Unverified Unverified Partially Verified Partially Verified Partially Verified Unverified Partially Verified Partially Verified Partially Verified Partially Verified Partially Verified | | - |
| 20-18-112-018-0000 20-18-410-016-0000 20-18-420-041-0000 20-18-425-031-0000 20-18-425-031-0000 20-19-204-016-0000 20-19-212-013-0000 20-18-427-022-0000 20-18-417-024-0000 20-18-411-016-0000 20-18-412-002-0000 20-18-212-024-0000 20-18-212-024-0000 20-18-212-024-0000 20-18-213-016-0000 20-18-213-016-0000 20-18-413-016-0000 20-18-413-016-0000 20-18-413-016-0000 20-18-413-016-0000 20-18-413-016-0000 | 6025 S HONORE ST 1821 W 63RD ST 5602 S DAMEN AVE 6043 S WOLCOTT AVE 5944 S MARSHFIELD AVE 6223 S HERNITIAGE AVE 6234 S WOLCOTT AVE 6339 S WOOD ST 6208 S WOOD ST 6208 S WOOD ST 6004 S HERNITIAGE AVE 6004 S HONORE ST 6003 S WOOD ST 6155 S HERNITIAGE AVE 6156 S HERNITIAGE AVE 6165 S HERNITIAGE AVE 6003 S WOOD ST 6208 S WINCHESTER AVE 61605 S HERNITIAGE AVE 6003 S WINCHESTER AVE 6033 S WINCHESTER AVE 6326 S HERNITIAGE AVE | Owned by City | | RS-3 RS-3 RS-3 RS-3 RS-3 RS-3 RS-3 RS-3 | 15 WEST ENGLEWOOD | Unverified Unverified Partially Verified Partially Verified Partially Verified Unverified Unverified Unverified Unverified Unverified Partially Verified Partially Verified Partially Verified Unverified | | - |
| 20-18-112-018-0000 20-18-410-016-0000 20-18-420-041-0000 20-18-425-031-0000 20-18-425-031-0000 20-19-212-013-0000 20-19-212-013-0000 20-18-412-024-0000 20-18-412-024-0000 20-18-412-012-0000 20-18-412-002-0000 20-18-225-010-0000 20-18-225-010-0000 20-18-212-024-0000 20-18-212-024-0000 20-18-412-002-0000 20-18-412-002-0000 20-18-413-016-0000 20-18-413-016-0000 20-18-409-010-00000 20-19-212-037-00000 20-19-212-037-00000 | 6025 S HONORE ST 1821 W 63RD ST 5602 S DAMEN AVE 6043 S WOLCOTT AVE 5944 S MARSHFIELD AVE 6223 S HERNITAGE AVE 6234 S WOLCOTT AVE 6399 S WOOD ST 6208 S WOOD ST 6208 S WOOD ST 6014 S HERNITAGE AVE 6031 S HORORE ST 6003 S WOOD ST 6625 S WINCHESTER AVE 6156 S HERNITAGE AVE 5604 S HERNITAGE AVE 6219 S HONORE ST 1121 W 63RD ST 6037 S HERNITAGE AVE 6032 S WINCHESTER AVE 6239 S HORORE ST 6037 S HERNITAGE AVE 6032 S WINCHESTER AVE 6033 S WINCHESTER AVE 6032 S HERNITAGE AVE | Owned by City | | RS-3 RS-3 RS-3 RS-3 RS-3 RS-3 RS-3 RS-3 | 15 WEST ENGLEWOOD | Unverified Unverified Partially Verified Partially Verified Partially Verified Unverified Partially Verified Unverified | | - |
| 20-18-112-018-0000 20-18-410-016-0000 20-18-406-041-0000 20-18-426-041-0000 20-18-425-031-0000 20-18-425-031-0000 20-19-212-013-0000 20-19-212-013-0000 20-18-412-022-0000 20-18-412-022-0000 20-18-412-022-0000 20-18-412-002-0000 20-18-225-010-0000 20-18-225-010-0000 20-18-220-02000 20-18-212-024-0000 20-18-212-024-0000 20-18-212-024-0000 20-18-213-016-0000 20-18-213-016-0000 20-18-212-038-0000 20-19-212-037-0000 20-19-212-037-0000 20-19-212-037-0000 | 6025 S HONORE ST 1821 W 63RD ST 5602 S DAMEN AVE 6043 S WOLCOTT AVE 5944 S MARSHFIELD AVE 6223 S HERMITAGE AVE 6234 S WOLCOTT AVE 6339 S WOOD ST 6439 S WOOD ST 6439 S WOOD ST 6014 S HERMITAGE AVE 6041 S HONORE ST 6003 S WOOD ST 6014 S HERMITAGE AVE 6052 S WINCHESTER AVE 6156 S HERMITAGE AVE 5604 S HERMITAGE AVE 6037 S HERMITAGE AVE 6037 S HERMITAGE AVE 6032 S WINCHESTER AVE 6326 S HERMITAGE AVE 6036 S HERMITAGE AVE 6037 S HERMITAGE AVE 6036 S HERMITAGE AVE | Owned by City | | RS-3 RS-3 RS-3 RS-3 RS-3 RS-3 RS-3 RS-3 | 15 WEST ENGLEWOOD | Unverified Unverified Partially Verified Partially Verified Partially Verified Unverified | | - |
| 20-18-112-018-0000 20-18-410-016-0000 20-18-420-041-0000 20-18-425-031-0000 20-18-425-031-0000 20-19-204-016-0000 20-19-212-013-0000 20-18-427-022-0000 20-18-417-024-0000 20-18-411-016-0000 20-18-412-002-0000 20-18-412-002-0000 20-18-212-024-0000 20-18-212-024-0000 20-18-213-027-0000 20-18-213-018-010000 20-18-213-018-010000 20-18-213-018-010000 20-18-213-018-0000 20-18-213-018-0000 20-18-213-018-0000 20-18-213-018-0000 20-18-213-018-0000 20-18-213-018-0000 20-18-213-018-0000 | 6025 S HONORE ST 1821 W 63RD ST 5602 S DAMEN AVE 6043 S WOLCOTT AVE 5944 S MARSHFIELD AVE 6223 S HERNITIAGE AVE 6234 S WOLCOTT AVE 6339 S WOOD ST 6208 S WOOD ST 6208 S WOOD ST 6014 S HERNITIAGE AVE 6041 S HONORE ST 6003 S WOOD ST 6155 S HERNITIAGE AVE 6156 S HERNITIAGE AVE 6165 S HERNITIAGE AVE 6041 S HONORE ST 6071 S HONORE ST 6071 S HERNITIAGE AVE 6165 S HERNITIAGE AVE 6219 S HONORE ST 6073 S HERNITIAGE AVE 6325 S HERNITIAGE AVE 6326 S HERNITIAGE AVE 6326 S HERNITIAGE AVE 6452 S HERNITIAGE AVE | Owned by City | | RS-3 RS-3 RS-3 RS-3 RS-3 RS-3 RS-3 RS-3 | 15 WEST ENGLEWOOD | Unverified Unverified Partially Verified Partially Verified Partially Verified Unverified Partially Verified Unverified | | - |

| 20-18-430-017-0000 | 6212 S MARSHFIELD AVE | Owned by City - | RS-3 | 15 WEST ENGLEWOOD | Unverified - | - |
|------------------------------------------------------------------------------------------------------------------------------------------------------------------------------------------------------------------|-------------------------------------------------------------------------------------------------------------------------------------------------------------------------------------|-----------------------------------------------------------------------------------------------------------------------------------------------------------------------------------------------------|--------------------------------------------------------------|------------------------------------------------------------------------------------------------------------------------|-------------------------------------------------------------------------------------------------------------------------|---------------------------------|
| 20-19-208-034-0000 | 6432 S WINCHESTER AVE | Owned by City - | RS-3 | 15 WEST ENGLEWOOD | Partially Verified - | - |
| 20-18-430-007-0000 | 6231 S PAULINA ST | Owned by City - | RS-3 | 15 WEST ENGLEWOOD | Unverified - | - |
| 20-07-404-001-0000 20-17-407-029-0000 | 1757 W 51ST ST 5942 S HALSTED ST | Owned by City - Owned by City - | B3-1 B2-2 | 16 NEW CITY 16 ENGLEWOOD | Unverified - Unverified - | - |
| 20-16-308-031-0000 | 6038 S UNION AVE | Owned by City - | RS-3 | 16 ENGLEWOOD | Unverified - | _ |
| 20-07-417-013-0000 | 5331 S WINCHESTER AVE | Owned by City - | RS-3 | 16 NEW CITY | Unverified - | - |
| 20-17-406-018-0000 | 5947 S PEORIA ST | Owned by City - | RS-3 | 16 ENGLEWOOD | Unverified - | - |
| 20-17-407-022-0000 | 5912 S HALSTED ST | Owned by City - | B2-2 | 16 ENGLEWOOD | Unverified - | - |
| 20-17-423-073-0000 | 807 W 61ST ST | Owned by City - | B2-2 | 16 ENGLEWOOD | Unverified - | - |
| 20-20-102-003-0000 | 1447 W 63RD ST | Owned by City - | B3-2 | 16 WEST ENGLEWOOD | Partially Verified | 11/15/2005 - |
| 20-17-405-014-0000 | 5923 S SANGAMON ST | Owned by City - | RS-3 | 16 ENGLEWOOD | Unverified - | - |
| 20-17-407-025-0000 | 5920 S HALSTED ST | Owned by City - | B2-2 | 16 ENGLEWOOD | Unverified - | - |
| 20-17-407-004-0000 20-16-300-008-0000 | 815 W 59TH ST 5919 S HALSTED ST | Owned by City - Owned by City - | C1-1 B2-2 | 16 ENGLEWOOD 16 ENGLEWOOD | Unverified - Unverified - | _ |
| 20-16-300-027-0000 | 5918 S EMERALD AVE | Owned by City - | RS-3 | 16 ENGLEWOOD | Unverified - | _ |
| 20-16-300-006-0000 | 5913 S HALSTED ST | Owned by City - | B2-2 | 16 ENGLEWOOD | Unverified - | - |
| 20-17-415-008-0000 | 6031 S GREEN ST | Owned by City - | RS-3 | 16 ENGLEWOOD | Verified | 7/28/1999 - |
| 20-16-307-018-0000 | 740 W 60TH PL | Owned by City - | RS-3 | 16 ENGLEWOOD | Unverified - | - |
| 20-16-307-002-0000 | 6011 S HALSTED ST | Owned by City - | B2-2 | 16 ENGLEWOOD | Unverified - | - |
| 20-16-307-016-0000 | 715 W 60TH ST | Owned by City - | RS-3 | 16 ENGLEWOOD | Unverified - | - |
| 20-17-407-031-0000 | 5948 S HALSTED ST | Owned by City - | B2-2 | 16 ENGLEWOOD | Unverified - | - |
| 20-16-300-018-0000 | 5949 S HALSTED ST | Owned by City - | B2-2 | 16 ENGLEWOOD | Unverified - | - |
| 20-17-405-036-0000 20-07-429-029-0000 | 5932 S PEORIA ST 5436 S PAULINA ST | Owned by City - Owned by City - | RS-3 RS-3 | 16 ENGLEWOOD 16 NEW CITY | Unverified - Unverified - | - |
| 20-20-205-031-0000 | 6356 S PEORIA ST | Owned by City - | RT-4 | 16 ENGLEWOOD | Unverified - | |
| 20-16-324-034-0000 | 706 W 63RD ST | Owned by City - | PD 74 | 16 ENGLEWOOD | Unverified - | _ |
| 20-17-431-002-0000 | 6217 S GREEN ST | Owned by City - | C1-3 | 16 ENGLEWOOD | Unverified - | - |
| 20-16-318-080-0000 | 6150 S WALLACE ST | Owned by City - | RS-3 | 16 ENGLEWOOD | Unverified - | - |
| 20-17-423-058-0000 | 806 W 63RD ST | Owned by City - | PD 1227 | 16 ENGLEWOOD | Unverified - | - |
| 20-16-315-104-0000 | 6123 S HALSTED ST | Owned by City - | B2-2 | 16 ENGLEWOOD | Unverified - | - |
| 20-17-415-031-0000 | 6050 S HALSTED ST | Owned by City - | B2-2 | 16 ENGLEWOOD | Unverified - | - |
| 20-07-305-026-0000 | 2019 W JAMES ST | Owned by City - | RS-3 | 16 NEW CITY | Unverified - | |
| 19-13-311-016-0000 | 6049 S WHIPPLE ST | Owned by City - | RS-3 | 16 CHICAGO LAWN | Verified | 7/29/1997 - |
| 20-17-305-014-0000 | 5922 S ADA ST | Owned by City - | RS-3 | 16 WEST ENGLEWOOD 16 ENGLEWOOD | Verified | 3/19/1991 - |
| 20-17-406-043-0000 20-16-300-042-0000 | 5944 S GREEN ST 734 W 60TH ST | Owned by City - Owned by City - | RS-3 B2-2 | 16 ENGLEWOOD | Partially Verified - Partially Verified - | |
| 20-20-408-014-0000 | 6833 S RACINE AVE | Owned by City - | B1-1 | 16 ENGLEWOOD | Verified | 5/21/1975 - |
| 20-20-214-009-0000 | 6427 S PEORIA ST | Owned by City - | RT-4 | 16 ENGLEWOOD | Partially Verified - | |
| 20-16-318-016-0000 | 725 W 61ST PL | Owned by City - | RS-3 | 16 ENGLEWOOD | Partially Verified - | - |
| 20-16-309-028-0000 | 644 W 61ST ST | Owned by City - | RS-3 | 16 ENGLEWOOD | Partially Verified - | - |
| 20-17-400-047-0000 | 5950 S RACINE AVE | Owned by City - | C1-1 | 16 WEST ENGLEWOOD | Partially Verified | 2/17/1970 - |
| 20-08-308-024-0000 | 5212 S JUSTINE ST | Owned by City - | RS-3 | 16 NEW CITY | Verified | 6/16/2004 - |
| 20-20-317-002-0000 | 1519 W 69TH ST | Owned by City - | RS-3 | 16 WEST ENGLEWOOD | Verified | 3/1/2000 - |
| 20-20-308-009-0000 | 6831 S ASHLAND AVE | Owned by City - | C1-2 | 16 WEST ENGLEWOOD | Verified | 2/14/2002 - |
| 20-17-218-024-0000 | 5759 S ABERDEEN ST | Owned by City - | RS-3 | 16 ENGLEWOOD | Verified | 5/24/1989 - |
| 20-17-128-008-0000 | 5830 S ADA ST | Owned by City - Owned by City - | M1-1 C2-2 | 16 WEST ENGLEWOOD 16 WEST ENGLEWOOD | Unverified - Unverified - | - |
| 20-18-223-042-0000 20-17-419-012-0000 | 5720 S ASHLAND AVE 6125 S CARPENTER ST | Owned by City - | RS-3 | 16 ENGLEWOOD | Unverified - | - |
| 20-17-321-040-0000 | 6134 S THROOP ST | Owned by City - | RS-3 | 16 WEST ENGLEWOOD | Unverified - | _ |
| 20-17-128-017-0000 | 1336 W 59TH ST | Owned by City - | C2-1 | 16 WEST ENGLEWOOD | Unverified - | - |
| 20-18-207-001-0000 | 1625 W GARFIELD BLVD | Owned by City - | B3-2 | 16 WEST ENGLEWOOD | Unverified - | - |
| 20-17-332-036-0000 | 1206 W 63RD ST | Owned by City - | C1-2 | 16 WEST ENGLEWOOD | Unverified - | - |
| 20-17-115-044-0000 | 5650 S RACINE AVE | Owned by City - | B1-1 | 16 WEST ENGLEWOOD | Unverified - | - |
| 20-17-116-011-0000 | 5725 S ASHLAND AVE | Owned by City - | PD 1142 | 16 WEST ENGLEWOOD | Unverified - | - |
| 20-17-410-039-0000 | 1044 W 61ST ST | Owned by City - | RS-3 | 16 ENGLEWOOD | Unverified - | - |
| 20-17-314-005-0000 20-07-426-014-0000 | 6011 S THROOP ST 5435 S WOLCOTT AVE | Owned by City - Owned by City - | RS-3 RS-3 | 16 WEST ENGLEWOOD 16 NEW CITY | Unverified - Unverified - | - |
| 20-07-420-014-0000 | 5242 S WINCHESTER AVE | Owned by City - | RS-3 | 16 NEW CITY | Unverified - | _ |
| 20-17-223-015-0000 | 5745 S GREEN ST | Owned by City - | RS-3 | 16 ENGLEWOOD | Unverified - | - |
| 20-17-211-032-0000 | 5624 S MORGAN ST | Owned by City - | RS-3 | 16 ENGLEWOOD | Unverified - | - |
| 20-17-212-008-0000 | 5621 S MORGAN ST | Owned by City - | RS-3 | 16 ENGLEWOOD | Unverified - | - |
| 20-07-420-011-0000 | 5357 S WOOD ST | Owned by City - | RS-3 | 16 NEW CITY | Verified | 7/3/2017 - |
| 20-19-313-017-0000 | 2214 W 69TH ST | Owned by City - | M1-1 | 16 CHICAGO LAWN | Unverified - | - |
| 20-19-402-039-0000 | 6740 S HONORE ST | Owned by City - | RS-3 | 16 WEST ENGLEWOOD | Unverified - | - |
| 20-20-402-009-0000 | 6723 S ABERDEEN ST | Owned by City - | RS-3 | 16 ENGLEWOOD | Unverified - | 7/5/2005 |
| 20-19-207-034-0000 20-20-309-002-0000 | 1619 W 63RD ST 6803 S JUSTINE ST | Owned by City - Owned by City - | C1-2 RS-3 | 16 WEST ENGLEWOOD 16 WEST ENGLEWOOD | Verified Unverified - | 7/5/2005 - |
| 20-20-410-004-0000 | 6807 S ABERDEEN ST | Owned by City - | RS-3 | 16 ENGLEWOOD | Unverified - | _ |
| 20-20-113-017-0000 | 6543 S JUSTINE ST | Owned by City - | RS-3 | 16 WEST ENGLEWOOD | Unverified - | - |
| 20-20-224-035-0000 | 1148 W MARQUETTE RD | Owned by City - | B3-1 | 16 ENGLEWOOD | Unverified - | - |
| 20-20-116-035-0000 | 1538 W MARQUETTE RD | Owned by City - | RS-3 | 16 WEST ENGLEWOOD | Unverified - | - |
| 20-20-201-051-0000 | 6316 S ABERDEEN ST | Owned by City - | RS-3 | 16 ENGLEWOOD | Unverified - | - |
| 20-20-202-004-0000 | 1051 W 63RD ST | Owned by City - | C1-2 | 16 ENGLEWOOD | Unverified - | - |
| 20-20-101-005-0000 | 1509 W 63RD ST | Owned by City - | B3-2 | 16 WEST ENGLEWOOD 16 WEST ENGLEWOOD | Unverified - Unverified - | - |
| 20-20-101-016-0000 | 6333 S JUSTINE ST | Owned by City - | RS-3 | | | - |
| 20-20-202-017-0000 20-20-202-025-0000 | 6343 S ABERDEEN ST 6322 S CARPENTER ST | Owned by City - Owned by City - | RS-3 RS-3 | 16 ENGLEWOOD 16 ENGLEWOOD | Unverified - Unverified - | - |
| 20-19-128-029-0000 | 6618 S SEELEY AVE | Owned by City - | RS-3 | 16 WEST ENGLEWOOD | Verified | 10/2/2016 - |
| 20-07-401-042-0000 | 5146 S WOLCOTT AVE | Owned by City - | RS-3 | 16 NEW CITY | Unverified - | , -, |
| 20-16-300-011-0000 | 5928 S HALSTED ST | Owned by City - | B2-2 | 16 ENGLEWOOD | Verified | 6/7/2005 - |
| 20-07-415-025-0000 | 5202 S ASHLAND AVE | Owned by City - | C1-2 | 16 NEW CITY | Unverified - | - |
| 20-16-300-023-0000 | 739 W 59TH ST | Owned by City - | B2-2 | 16 ENGLEWOOD | Unverified - | - |
| 20-16-300-021-0000 | 5965 S HALSTED ST | Owned by City - | B2-2 | 16 ENGLEWOOD | Verified | 5/21/2004 - |
| 20-17-407-032-0000 | 5950 S HALSTED ST | Owned by City - | B2-2 | 16 ENGLEWOOD | Unverified - | - |
| 20-16-300-013-0000 20-17-431-001-0000 | 5935 S HALSTED ST 6215 S GREEN ST | Owned by City - Owned by City - | B2-2 C1-3 | 16 ENGLEWOOD 16 ENGLEWOOD | Unverified - Unverified - | - |
| 20-17-431-001-0000 | 6215 S GREEN ST 611 W 61ST PL | Owned by City - | RS-3 | 16 ENGLEWOOD | Unverified - | - |
| | | Owned by City - | B2-2 | 16 ENGLEWOOD | Unverified - | - |
| 20-17-423-044-0000 | 6122 S HALSTED ST | , | B2-2 | 16 ENGLEWOOD | Unverified - | - |
| | 6122 S HALSTED ST 807 W 61ST ST | Owned by City - | | 16 ENGLEWOOD | | |
| 20-17-423-044-0000 | | Owned by City - Owned by City - | B2-2 | 10 LINGLEWOOD | Unverified - | - |
| 20-17-423-044-0000 20-17-423-065-0000 20-17-423-069-0000 20-16-315-090-0000 | 807 W 61ST ST 807 W 61ST ST 751 W 61ST ST | Owned by City - Owned by City - | B2-2 | 16 ENGLEWOOD | Unverified - | - |
| 20-17-423-044-0000 20-17-423-065-0000 20-17-423-069-0000 20-16-315-090-0000 20-17-421-022-0000 | 807 W 61ST ST 807 W 61ST ST 751 W 61ST ST 6106 S PEORIA ST | Owned by City - Owned by City - Owned by City - | B2-2 RS-3 | 16 ENGLEWOOD 16 ENGLEWOOD | Unverified - Unverified - | - - - |
| 20-17-423-044-0000 20-17-423-065-0000 20-17-423-069-0000 20-16-315-090-0000 20-17-421-022-0000 20-16-315-087-0000 | 807 W 61ST ST 807 W 61ST ST 751 W 61ST ST 6106 S PEORIA ST 751 W 61ST ST | Owned by City - Owned by City - Owned by City - Owned by City - | B2-2 RS-3 B2-2 | 16 ENGLEWOOD 16 ENGLEWOOD 16 ENGLEWOOD | Unverified - Unverified - Unverified - | - - - - |
| 20-17-423-044-0000 20-17-423-065-0000 20-17-423-069-0000 20-16-315-090-0000 20-17-421-022-0000 20-16-315-087-0000 20-17-323-004-0000 | 807 W 61ST ST 807 W 61ST ST 751 W 61ST ST 6106 S PEORIA ST 751 W 61ST ST 6149 S THROOP ST | Owned by City - Owned by City - Owned by City - Owned by City - Owned by City Y | B2-2 RS-3 B2-2 RS-3 | 16 ENGLEWOOD 16 ENGLEWOOD 16 ENGLEWOOD 16 WEST ENGLEWOOD | Unverified - Unverified - Unverified - Partially Verified - | - - - - 4 for food |
| 20-17-423-044-0000 20-17-423-065-0000 20-17-423-069-0000 20-16-315-090-0000 20-17-421-022-0000 20-16-315-087-0000 20-17-323-004-0000 20-17-229-029-0000 | 807 W 615T ST 807 W 615T ST 751 W 615T ST 6106 S PEORIA ST 751 W 615T ST 6149 S THROOP ST 924 W 59TH ST | Owned by City - Owned by City - Owned by City - Owned by City - Owned by City Y Owned by City - | B2-2 RS-3 B2-2 RS-3 B3-1 | 16 ENGLEWOOD 16 ENGLEWOOD 16 ENGLEWOOD 16 WEST ENGLEWOOD 16 ENGLEWOOD | Unverified - Unverified - Unverified - Partially Verified - Verified | - - - - 4/25/2006 - |
| 20-17-423-044-0000 20-17-423-065-0000 20-17-423-069-0000 20-16-315-090-0000 20-17-421-022-0000 20-16-315-087-0000 20-17-323-004-0000 20-17-229-029-0000 20-16-309-034-0000 | 807 W 61ST ST 807 W 61ST ST 751 W 61ST ST 6106 S PEORIA ST 751 W 61ST ST 6149 S THROOP ST 924 W 59TH ST 6032 S WALLACE ST | Owned by City - | B2-2 RS-3 B2-2 RS-3 B3-1 RS-3 | 16 ENGLEWOOD 16 ENGLEWOOD 16 WEST ENGLEWOOD 16 ENGLEWOOD 16 ENGLEWOOD 16 ENGLEWOOD | Unverified - Unverified - Unverified - Partially Verified - Verified Partially Verified - | - |
| 20-17-423-044-0000 20-17-423-055-0000 20-17-423-065-0000 20-16-315-090-0000 20-17-421-022-0000 20-17-323-004-0000 20-17-323-004-0000 20-17-229-029-0000 20-16-309-034-0000 20-17-129-013-0000 | 807 W 615T ST 807 W 615T ST 751 W 615T ST 6106 S PEORIA ST 751 W 615T ST 6149 S THROOP ST 924 W 59TH ST 6032 S WALLACE ST 5842 S THROOP ST | Owned by City - Owned by City Y Owned by City - Owned by City - Owned by City - | B2-2 RS-3 B2-2 RS-3 B3-1 | 16 ENGLEWOOD 16 ENGLEWOOD 16 ENGLEWOOD 16 WEST ENGLEWOOD 16 ENGLEWOOD 16 ENGLEWOOD 16 WEST ENGLEWOOD | Unverified - Unverified - Unverified - Partially Verified - Verified - Verified - Verified | 4/25/2006 - 5/13/1999 - |
| 20-17-423-044-0000 20-17-423-065-0000 20-17-423-069-0000 20-16-315-090-0000 20-17-421-022-0000 20-16-315-087-0000 20-17-323-004-0000 20-17-229-029-0000 20-16-309-034-0000 | 807 W 61ST ST 807 W 61ST ST 751 W 61ST ST 6106 S PEORIA ST 751 W 61ST ST 6149 S THROOP ST 924 W 59TH ST 6032 S WALLACE ST | Owned by City - | B2-2 RS-3 B2-2 RS-3 B3-1 RS-3 M1-1 | 16 ENGLEWOOD 16 ENGLEWOOD 16 WEST ENGLEWOOD 16 ENGLEWOOD 16 ENGLEWOOD 16 ENGLEWOOD | Unverified - Unverified - Unverified - Partially Verified - Verified Partially Verified - | - |
| 20-17-423-044-0000 20-17-423-065-0000 20-17-423-069-0000 20-16-315-090-0000 20-16-315-090-0000 20-16-315-087-0000 20-17-323-004-0000 20-16-309-034-0000 20-16-309-034-0000 20-17-129-013-0000 20-16-318-010-0000 | 807 W 615T ST 807 W 615T ST 751 W 615T ST 6106 S PEORIA ST 751 W 615T ST 6149 S THROOP ST 924 W 59TH ST 6032 S WALLACE ST 5842 S THROOP ST 725 W 615T PL | Owned by City | B2-2 RS-3 B2-2 RS-3 B3-1 RS-3 M1-1 RS-3 | 16 ENGLEWOOD 16 ENGLEWOOD 16 ENGLEWOOD 16 WEST ENGLEWOOD 16 ENGLEWOOD 16 ENGLEWOOD 16 WEST ENGLEWOOD 16 WEST ENGLEWOOD | Unverified - Unverified - Unverified - Partially Verified - Verified Partially Verified - Verified Partially Verified - | - |

| 20-17-329-026-0000 | 6220 S ADA ST | Owned by City - | RT-4 | 16 WEST ENGLEWOOD | Verified | 11/9/1989 - |
|--------------------------------------------------------------------------------------|----------------------------------------------------------|-------------------------------------------------|----------------------|-------------------------------------------------------------|--------------------------|---------------------------------------|
| 20-19-128-022-0000 | 6657 S HOYNE AVE | Owned by City - | RS-3 | 16 WEST ENGLEWOOD | Verified | 7/31/1992 - |
| 20-17-401-012-0000 | 5913 S MAY ST | Owned by City - | B3-1 | 16 ENGLEWOOD | Verified | 3/25/1976 - |
| 20-17-304-017-0000 | 5931 S LOOMIS BLVD | Owned by City - | RS-3 | 16 WEST ENGLEWOOD | Verified | 9/27/1994 - |
| 20-17-128-014-0000 | 1346 W 59TH ST | Owned by City - | M1-1 | 16 WEST ENGLEWOOD | Unverified | |
| 20-17-417-034-0000 | 6146 S ABERDEEN ST | Owned by City - | RS-3 | 16 ENGLEWOOD | Unverified | |
| 20-17-229-017-0000 | 5808 S PEORIA ST | Owned by City - | RS-3 | 16 ENGLEWOOD | Unverified | |
| 20-17-105-024-0000 | 5524 S THROOP ST | Owned by City - | RS-3 | 16 WEST ENGLEWOOD | Unverified | |
| 20-17-109-025-0000 | 5606 S LAFLIN ST | Owned by City - | RS-3 | 16 WEST ENGLEWOOD | Unverified | |
| 20-17-408-001-0000 | 6001 S RACINE AVE | Owned by City - | B1-1 | 16 ENGLEWOOD | Unverified | |
| 20-17-307-037-0000 | 5942 S RACINE AVE | Owned by City - | C1-1 | 16 WEST ENGLEWOOD | Unverified | |
| 20-17-130-019-0000 | 5835 S THROOP ST | Owned by City - | M1-1 | 16 WEST ENGLEWOOD | Unverified | |
| 20-17-130-034-0000 | 1238 W 59TH ST | Owned by City - | M1-1 | 16 WEST ENGLEWOOD | Verified | 12/2/1996 - |
| 20-17-110-018-0000 | 5643 S LAFLIN ST | Owned by City - | RS-3 | 16 WEST ENGLEWOOD | Unverified | _ |
| 20-17-331-028-0000 | 6236 S ELIZABETH ST | Owned by City - | RS-3 | 16 WEST ENGLEWOOD | Unverified | _ |
| 20-17-313-006-0000 | 6047 S ADA ST | Owned by City - | RS-3 | 16 WEST ENGLEWOOD | Unverified | _ |
| 20-17-313-011-0000 | 6059 S ADA ST | Owned by City - | RS-3 | 16 WEST ENGLEWOOD | Unverified | _ |
| 20-17-118-020-0000 | 5751 S LAFLIN ST | Owned by City - | RS-3 | 16 WEST ENGLEWOOD | Unverified | _ |
| 20-17-122-003-0000 | 5709 S THROOP ST | Owned by City - | RS-3 | 16 WEST ENGLEWOOD | Unverified | _ |
| 20-17-122-018-0000 | 5741 S THROOP ST | Owned by City - | RS-3 | 16 WEST ENGLEWOOD | Unverified | _ |
| 20-07-421-043-0000 | 5346 S PAULINA ST | Owned by City - | RS-3 | 16 NEW CITY | Unverified | _ |
| 20-07-425-032-0000 | 5432 S WOLCOTT AVE | Owned by City - | RS-3 | 16 NEW CITY | Unverified | _ |
| 20-07-409-015-0000 | 5235 S WINCHESTER AVE | Owned by City - | RS-3 | 16 NEW CITY | Unverified | _ |
| 20-07-412-012-0000 | 5229 S WOOD ST | Owned by City - | RS-3 | 16 NEW CITY | Unverified | _ |
| 20-08-308-003-0000 | 5204 S ASHLAND AVE | Owned by City - | C1-2 | 16 NEW CITY | Unverified | _ |
| 20-17-227-012-0000 | 5835 S CARPENTER ST | Owned by City - | RS-3 | 16 ENGLEWOOD | Unverified | _ |
| 20-17-208-008-0000 | 5619 S RACINE AVE | Owned by City - | B3-2 | 16 ENGLEWOOD | Unverified | |
| 20-17-203-003-0000 | 5626 S MORGAN ST | Owned by City - | RS-3 | 16 ENGLEWOOD | Unverified | |
| 20-17-217-033-0000 | 5721 S MAY ST | Owned by City - | RS-3 | 16 ENGLEWOOD | Unverified | |
| 20-19-404-030-0000 | 6752 S HERMITAGE AVE | Owned by City - | RS-3 | 16 WEST ENGLEWOOD | Unverified | |
| 20-20-104-011-0000 | 6330 S ADA ST | Owned by City - | RT-4 | 16 WEST ENGLEWOOD | Unverified | |
| 20-20-209-035-0000 | 6436 S ABERDEEN ST | | RS-3 | 16 ENGLEWOOD | Unverified | |
| 20-20-209-035-0000 | 6710 S MARSHFIELD AVE | Owned by City - Owned by City - | RS-3 | 16 WEST ENGLEWOOD | Unverified | - |
| 20-19-406-027-0000 | 6533 S MAY ST | Owned by City - | RS-3 | 16 ENGLEWOOD | Unverified | - |
| | 6939 S JUSTINE ST | | | 16 WEST ENGLEWOOD | | - |
| 20-20-317-019-0000 20-20-113-023-0000 | | Owned by City - | RS-3 | | Unverified | - |
| | 6500 S LAFLIN ST 6324 S HOYNE AVE | Owned by City - Owned by City - | RS-3 | 16 WEST ENGLEWOOD | Unverified | - |
| 20-19-105-031-0000 | | | RS-3 | 16 WEST ENGLEWOOD | Unverified Unverified | - |
| 20-20-224-034-0000 | 1151 W MARQUETTE RD | Owned by City - | B3-1 | 16 ENGLEWOOD | | - |
| 20-20-301-026-0000 | 6753 S JUSTINE ST | Owned by City - | RS-3 | 16 WEST ENGLEWOOD | Unverified | - |
| 20-20-303-023-0000 | 6747 S BISHOP ST | Owned by City - | RS-3 | 16 WEST ENGLEWOOD | Unverified | |
| 20-20-202-010-0000 | 6318 S ABERDEEN ST | Owned by City - | RS-3 | 16 ENGLEWOOD | Unverified | |
| 20-07-403-014-0000 | 5123 S HONORE ST | Owned by City - | RS-3 | 16 NEW CITY | Unverified | - |
| 20-16-309-035-0000 | 6034 S WALLACE ST | Owned by City - | RS-3 | 16 ENGLEWOOD | Unverified | - |
| 20-17-405-041-0000 | 5946 S PEORIA ST | Owned by City - | RS-3 | 16 ENGLEWOOD | Unverified | - |
| 20-17-407-026-0000 | 5926 S HALSTED ST | Owned by City - | B2-2 | 16 ENGLEWOOD | Unverified | - |
| 20-17-407-028-0000 | 5940 S HALSTED ST | Owned by City - | B2-2 | 16 ENGLEWOOD | Unverified | - |
| 20-17-230-015-0000 | 5800 S ADA ST | Owned by City - | M1-1 | 16 WEST ENGLEWOOD | Partially Verified | - |
| 20-17-423-050-0000 | 6134 S HALSTED ST | Owned by City - | B2-2 | 16 ENGLEWOOD | Unverified | - |
| 20-17-423-054-0000 | 806 W 63RD ST | Owned by City - | PD 1227 | 16 ENGLEWOOD | Unverified | - |
| 20-17-407-023-0000 | 5916 S HALSTED ST | Owned by City - | B2-2 | 16 ENGLEWOOD | Unverified | - |
| 20-17-407-021-0000 | 5910 S HALSTED ST | Owned by City - | B2-2 | 16 ENGLEWOOD | Unverified | - |
| 20-17-415-007-0000 | 6031 S GREEN ST | Owned by City - | RS-3 | 16 ENGLEWOOD | Unverified | |
| 20-16-307-011-0000 | 729 W 60TH ST | Owned by City - | RS-3 | 16 ENGLEWOOD | Unverified | |
| 20-17-407-033-0000 | 5954 S HALSTED ST | Owned by City - | B2-2 | 16 ENGLEWOOD | Unverified | |
| 20-16-300-017-0000 | 5945 S HALSTED ST | Owned by City - | B2-2 | 16 ENGLEWOOD | Unverified | |
| 20-16-300-012-0000 | 5933 S HALSTED ST | Owned by City - | B2-2 | 16 ENGLEWOOD | Verified | 8/16/2005 - |
| 20-16-321-043-0000 | 649 W 62ND ST | Owned by City - | RS-3 | 16 ENGLEWOOD | Unverified | |
| 20-17-423-055-0000 | 806 W 63RD ST | Owned by City - | PD 1227 | 16 ENGLEWOOD | Unverified | |
| 20-17-423-045-0000 | 6124 S HALSTED ST | Owned by City - | B2-2 | 16 ENGLEWOOD | Unverified | |
| 20-17-423-062-0000 | 6114 S HALSTED ST | Owned by City - | B2-2 | 16 ENGLEWOOD | Unverified | |
| 20-16-315-095-0000 | 6111 S HALSTED ST | Owned by City - | B2-2 | 16 ENGLEWOOD | Unverified | |
| 20-17-415-030-0000 | 6048 S HALSTED ST | Owned by City - | B2-2 | 16 ENGLEWOOD | Unverified | |
| 20-07-322-003-0000 | 5407 S HOYNE AVE | Owned by City - | RS-3 | 16 NEW CITY | Unverified | |
| 20-07-404-010-0000 | 1733 W 51ST ST | Owned by City - | B3-1 | 16 NEW CITY | Verified | 11/21/1998 - |
| 20-17-424-004-0000 | 6213 S RACINE AVE | Owned by City - | C1-1 | 16 ENGLEWOOD | Verified | 9/23/1997 - |
| 20-17-116-002-0000 | 5705 S ASHLAND AVE | Owned by City - | C2-2 | 16 WEST ENGLEWOOD | Verified | 10/19/1999 - |
| 20-16-307-004-0000 | 6023 S HALSTED ST | Owned by City - | B2-2 | 16 ENGLEWOOD | Partially Verified | |
| 20-17-123-043-0000 | 5754 S RACINE AVE | Owned by City - | B1-1 | 16 WEST ENGLEWOOD | Verified | 6/26/2002 - |
| 20-20-214-006-0000 | 6417 S PEORIA ST | Owned by City - | RT-4 | 16 ENGLEWOOD | Partially Verified | |
| 20-16-321-049-0000 | 629 W 62ND ST | Owned by City - | RS-3 | 16 ENGLEWOOD | Partially Verified | |
| 20-16-318-094-0000 | 6141 S HALSTED ST | Owned by City - | C1-2 | 16 ENGLEWOOD | Partially Verified | |
| 20-16-318-063-0000 | 600 W 62ND ST | Owned by City - | RS-3 | 16 ENGLEWOOD | Partially Verified | |
| 20-07-403-034-0000 | 5130 S WOOD ST | Owned by City - | RS-3 | 16 NEW CITY | Verified | 2/23/2016 - |
| 20-16-318-013-0000 | 725 W 61ST PL | Owned by City - | RS-3 | 16 ENGLEWOOD | | |
| 20-17-421-001-0000 | 6101 S SANGAMON ST | Owned by City - | RS-3 | 16 ENGLEWOOD | | |
| 20-17-414-015-0000 | 6035 S PEORIA ST | Owned by City - | RS-3 | 16 ENGLEWOOD | | |
| 20-17-324-007-0000 | 6153 S ELIZABETH ST | Owned by City - | RS-3 | 16 WEST ENGLEWOOD | Verified | 3/12/1982 - |
| 20-17-123-027-0000 | 5704 S RACINE AVE | Owned by City - | B1-1 | 16 WEST ENGLEWOOD | Unverified | |
| 20-17-125-011-0000 | 5843 S JUSTINE ST | Owned by City - | M1-1 | 16 WEST ENGLEWOOD | Unverified | |
| 20-17-128-013-0000 | 1348 W 59TH ST | Owned by City - | M1-1 | 16 WEST ENGLEWOOD | Unverified | |
| 20-17-418-013-0000 | 6121 S ABERDEEN ST | Owned by City - | RS-3 | 16 ENGLEWOOD | Unverified | |
| 20-17-418-021-0000 | 6143 S ABERDEEN ST | Owned by City - | RS-3 | 16 ENGLEWOOD | Unverified | |
| 20-17-102-036-0000 | 1457 W GARFIELD BLVD | Owned by City - | RT-4 | 16 WEST ENGLEWOOD | Unverified | |
| 20-17-321-048-0000 | 6152 S THROOP ST | Owned by City - | RS-3 | 16 WEST ENGLEWOOD | Unverified | |
| 20-17-109-015-0000 | 5639 S JUSTINE ST | Owned by City - | RS-3 | 16 WEST ENGLEWOOD | Unverified | |
| 20-17-307-035-0000 | 5938 S RACINE AVE | Owned by City - | C1-1 | 16 WEST ENGLEWOOD | Unverified | |
| 20-17-114-001-0000 | 5601 S THROOP ST | Owned by City - | RS-3 | 16 WEST ENGLEWOOD | Unverified | |
| 20-17-426-004-0000 | 6209 S ABERDEEN ST | Owned by City - | RS-3 | 16 ENGLEWOOD | Unverified | |
| 20-18-400-027-0000 | 5914 S WINCHESTER AVE | Owned by City - | RS-3 | 16 WEST ENGLEWOOD | Unverified | |
| 20-17-116-012-0000 | 5737 S ASHLAND AVE | Owned by City - | PD 1142 | 16 WEST ENGLEWOOD | Unverified | |
| 20-17-400-027-0000 | 5955 S RACINE AVE | Owned by City - | RS-3 | 16 ENGLEWOOD | Unverified | |
| 20-17-401-007-0000 | 1111 W 59TH ST | Owned by City - | B3-1 | 16 ENGLEWOOD | Unverified | |
| 20-07-425-011-0000 | 5429 S WINCHESTER AVE | Owned by City - | RS-3 | 16 NEW CITY | Unverified | |
| 20-17-209-014-0000 | 5633 S MAY ST | Owned by City - | RS-3 | 16 ENGLEWOOD | Unverified | |
| 20-07-401-039-0000 | 5140 S WOLCOTT AVE | Owned by City - | RS-3 | 16 NEW CITY | Verified | 9/21/2017 - |
| | 2038 W 68TH PL | Owned by City - | RS-2 | 16 WEST ENGLEWOOD | Unverified | |
| 20-19-316-029-0000 | | | RS-3 | 16 WEST ENGLEWOOD | Unverified | |
| 20-19-316-029-0000 20-19-401-018-0000 | 6735 S WINCHESTER AVE | Owned by City - | | | | |
| | 6735 S WINCHESTER AVE 6810 S JUSTINE ST | Owned by City - Owned by City - | RS-3 | 16 WEST ENGLEWOOD | Unverified | |
| 20-19-401-018-0000 | | | | | Unverified Unverified | - - |
| 20-19-401-018-0000 20-20-308-019-0000 20-20-107-001-0000 20-20-316-040-0000 | 6810 S JUSTINE ST 1225 W 63RD ST 6950 S JUSTINE ST | Owned by City - Owned by City - Owned by City - | RS-3 C1-2 RS-3 | 16 WEST ENGLEWOOD 16 WEST ENGLEWOOD 16 WEST ENGLEWOOD | Unverified Unverified | - - - |
| 20-19-401-018-0000 20-20-308-019-0000 20-20-107-001-0000 | 6810 S JUSTINE ST 1225 W 63RD ST | Owned by City - Owned by City - | RS-3 C1-2 | 16 WEST ENGLEWOOD 16 WEST ENGLEWOOD | Unverified | · · · · · · · · · · · · · · · · · · · |

| 20-19-106-025-0000 | 6351 S HOYNE AVE | Owned by City - | RS-3 | 16 WEST ENGLEWOOD | Unverified - | - |
|------------------------------------------|----------------------------------------|------------------------------------|--------------|-------------------------------------|------------------------------|----------------------------|
| 20-20-225-038-0000 | 1122 W MARQUETTE RD | Owned by City - | RS-3 | 16 ENGLEWOOD | Unverified - | - |
| 20-20-101-003-0000 | 1515 W 63RD ST | Owned by City - | B3-2 | 16 WEST ENGLEWOOD | Unverified - | - |
| 20-17-221-025-0000 | 5716 S PEORIA ST | Owned by City - | RS-3 | 16 ENGLEWOOD | Partially Verified - | - |
| 20-07-303-012-0000 | 2029 W 51ST ST | Owned by City - | B3-1 | 16 NEW CITY | Verified | 4/20/1995 - |
| 20-07-323-003-0000 | 5407 S SEELEY AVE | Owned by City - | RS-3 | 16 NEW CITY | Unverified - | - |
| 20-16-318-008-0000 | 725 W 61ST PL | Owned by City - | RS-3 | 16 ENGLEWOOD | Unverified - | - |
| 20-07-416-022-0000 | 5355 S DAMEN AVE | Owned by City - | RS-3 | 16 NEW CITY | Unverified - | - |
| 20-16-300-009-0000 | 5919 S HALSTED ST | Owned by City - | B2-2 | 16 ENGLEWOOD | Unverified - | - |
| 20-17-404-003-0000 | 949 W 59TH ST | Owned by City - | B3-1 | 16 ENGLEWOOD | Unverified - | - |
| 20-17-404-007-0000 | 941 W 59TH ST | Owned by City - | B3-1 | 16 ENGLEWOOD | Unverified - | - |
| 20-16-307-026-0000 | 718 W 60TH PL | Owned by City - | RS-3 | 16 ENGLEWOOD | Unverified - | - |
| 20-17-414-002-0000 | 6003 S PEORIA ST | Owned by City - | RS-3 | 16 ENGLEWOOD | Unverified - | - |
| 20-20-214-008-0000 | 6423 S PEORIA ST | Owned by City - | RT-4 | 16 ENGLEWOOD | Unverified - | - |
| 20-20-204-030-0000 | 6332 S SANGAMON ST | Owned by City - | RT-4 | 16 ENGLEWOOD | Unverified - | - |
| 20-16-321-090-0000 | 610 W ENGLEWOOD AVE | Owned by City - | RS-3 | 16 ENGLEWOOD | Unverified - | - |
| 20-16-318-076-0000 | 618 W 62ND ST | Owned by City - | RS-3 | 16 ENGLEWOOD | Unverified - | - |
| 20-16-318-027-0000 | 715 W 61ST PL | Owned by City - | RS-3 | 16 ENGLEWOOD | Verified | 5/27/1975 - |
| 20-16-315-103-0000 | 6119 S HALSTED ST | Owned by City - | B2-2 | 16 ENGLEWOOD | Unverified - | - |
| 20-16-315-099-0000 | 751 W 61ST ST | Owned by City - | B2-2 | 16 ENGLEWOOD | Unverified - | - |
| 20-16-315-068-0000 | 622 W 61ST PL | Owned by City - | RS-3 | 16 ENGLEWOOD | Unverified - | - |
| 20-16-308-002-0000 | 6035 S HALSTED ST | Owned by City - | B2-2 | 16 ENGLEWOOD | Unverified - | - |
| 20-16-309-030-0000 | 638 W 61ST ST | Owned by City - | RS-3 | 16 ENGLEWOOD | Unverified - | - |
| 20-07-303-037-0000 | 2020 W 51ST PL | Owned by City - | RS-3 | 16 NEW CITY | Unverified - | |
| 20-07-306-020-0000 | 5134 S DAMEN AVE | Owned by City - | B3-1 | 16 NEW CITY | Verified | 7/29/1997 - |
| 20-17-414-010-0000 | 6023 S PEORIA ST | Owned by City - | RS-3 | 16 ENGLEWOOD | Partially Verified - | |
| 20-17-303-031-0000 | 5952 S LOOMIS BLVD | Owned by City - | RS-3 | 16 WEST ENGLEWOOD | Verified | 9/5/2006 - |
| 20-16-321-054-0000 | 615 W 62ND ST | Owned by City - | RS-3 | 16 ENGLEWOOD | Partially Verified - | - |
| 20-16-318-083-0000 | 6125 S HALSTED ST | Owned by City - | B2-2 | 16 ENGLEWOOD | Partially Verified - | - |
| 20-17-423-053-0000 | 806 W 63RD ST | Owned by City - | PD 1227 | 16 ENGLEWOOD | Partially Verified - | - |
| 20-16-318-019-0000 | 725 W 61ST PL | Owned by City - | RS-3 | 16 ENGLEWOOD | Partially Verified - | - |
| 20-16-315-005-0000 | 641 W 61ST ST | Owned by City - | RS-3 | 16 ENGLEWOOD | Partially Verified - | - |
| 20-16-315-040-0000 20-17-415-038-0000 | 601 W 61ST ST | Owned by City - | RS-3 | 16 ENGLEWOOD | Partially Verified - | 2/47/4070 |
| | 6056 S HALSTED ST | Owned by City - | B2-2 | 16 ENGLEWOOD | Verified | 2/17/1970 - |
| 20-18-300-005-0000 20-17-203-024-0000 | 5927 S WESTERN AVE | Owned by City - Owned by City - | M2-2 | 16 CHICAGO LAWN | Verified | 5/28/1998 - 1/31/2013 - |
| | 5526 S MORGAN ST | , , | RS-3 C1-2 | 16 ENGLEWOOD | Verified | |
| 20-17-424-038-0000 | 1138 W 63RD ST 2148 W 51ST PL | Owned by City - | | 16 ENGLEWOOD | Verified | 6/2/2000 - |
| 20-07-302-024-0000 20-17-128-007-0000 | 5845 S LOOMIS BLVD | Owned by City - Owned by City - | RS-3 M1-1 | 16 NEW CITY 16 WEST ENGLEWOOD | Unverified - Unverified - | - |
| 20-17-128-007-0000 | 6206 S LAFLIN ST | Owned by City - | RS-3 | 16 WEST ENGLEWOOD | Unverified - | |
| 20-17-326-039-0000 | 1500 W 63RD ST | Owned by City - | B3-2 | 16 WEST ENGLEWOOD | Unverified - | - |
| 20-17-320-033-0000 | 5520 S MAY ST | Owned by City - | RS-3 | 16 ENGLEWOOD | Unverified - | - |
| 20-17-332-031-0000 | 1218 W 63RD ST | Owned by City - | C1-2 | 16 WEST ENGLEWOOD | Unverified - | |
| 20-17-400-004-0000 | 1149 W 59TH ST | Owned by City - | B3-1 | 16 ENGLEWOOD | Unverified - | |
| 20-18-400-028-0000 | 5916 S WINCHESTER AVE | Owned by City - | RS-3 | 16 WEST ENGLEWOOD | Unverified - | |
| 20-17-116-004-0000 | 5715 S ASHLAND AVE | Owned by City - | PD 1142 | 16 WEST ENGLEWOOD | Unverified - | |
| 20-17-116-010-0000 | 5733 S ASHLAND AVE | Owned by City - | PD 1142 | 16 WEST ENGLEWOOD | Unverified - | _ |
| 20-17-313-010-0000 | 6057 S ADA ST | Owned by City - | RS-3 | 16 WEST ENGLEWOOD | Unverified - | _ |
| 20-17-315-042-0000 | 6054 S RACINE AVE | Owned by City - | B1-1 | 16 WEST ENGLEWOOD | Unverified - | - |
| 20-18-214-017-0000 | 5643 S PAULINA ST | Owned by City - | RS-3 | 16 WEST ENGLEWOOD | Unverified - | _ |
| 20-17-401-003-0000 | 1119 W 59TH ST | Owned by City - | B3-1 | 16 ENGLEWOOD | Unverified - | - |
| 20-17-402-027-0000 | 5957 S ABERDEEN ST | Owned by City - | RS-3 | 16 ENGLEWOOD | Unverified - | _ |
| 20-17-403-006-0000 | 1007 W 59TH ST | Owned by City - | B3-1 | 16 ENGLEWOOD | Unverified - | _ |
| 20-17-116-026-0000 | 5716 S JUSTINE ST | Owned by City - | RS-3 | 16 WEST ENGLEWOOD | Unverified - | _ |
| 20-07-419-002-0000 | 5303 S HONORE ST | Owned by City - | RS-3 | 16 NEW CITY | Unverified - | _ |
| 20-08-308-004-0000 | 5207 S ASHLAND AVE | Owned by City - | C1-2 | 16 NEW CITY | Unverified - | - |
| 20-17-208-001-0000 | 5601 S RACINE AVE | Owned by City - | B3-2 | 16 ENGLEWOOD | Unverified - | |
| 20-17-208-022-0000 | 5653 S RACINE AVE | Owned by City - | RS-3 | 16 ENGLEWOOD | Unverified - | |
| 20-17-211-034-0000 | 5628 S MORGAN ST | Owned by City - | RS-3 | 16 ENGLEWOOD | Unverified - | - |
| 20-17-213-015-0000 | 5645 S SANGAMON ST | Owned by City - | RS-3 | 16 ENGLEWOOD | Unverified - | - |
| 20-08-301-007-0000 | 1511 W 51ST ST | Owned by City - | B3-2 | 16 NEW CITY | Unverified - | - |
| 20-19-313-007-0000 | 6815 S BELL AVE | Owned by City - | M1-1 | 16 CHICAGO LAWN | Unverified - | - |
| 20-19-316-015-0000 | 2021 W 68TH ST | Owned by City - | RS-2 | 16 WEST ENGLEWOOD | Unverified - | - |
| 20-19-400-032-0000 | 6724 S WINCHESTER AVE | Owned by City - | RS-3 | 16 WEST ENGLEWOOD | Unverified - | - |
| 20-19-400-034-0000 | 6730 S WINCHESTER AVE | Owned by City - | RS-3 | 16 WEST ENGLEWOOD | Unverified - | - |
| 20-19-401-006-0000 | 1909 W MARQUETTE RD | Owned by City - | RS-3 | 16 WEST ENGLEWOOD | Unverified - | - |
| 20-19-401-047-0000 | 1913 W MARQUETTE RD | Owned by City - | RS-3 | 16 WEST ENGLEWOOD | Unverified - | - |
| 20-20-401-029-0000 | 6715 S ABERDEEN ST | Owned by City - | RS-3 | 16 ENGLEWOOD | Unverified - | = |
| 20-20-102-013-0000 | 6321 S LAFLIN ST | Owned by City - | RS-3 | 16 WEST ENGLEWOOD | Unverified - | = |
| 20-20-105-001-0000 | 1323 W 63RD ST | Owned by City - | C1-2 | 16 WEST ENGLEWOOD | Unverified - | - |
| 20-20-105-004-0000 | 1315 W 63RD ST | Owned by City - | C1-2 | 16 WEST ENGLEWOOD | Unverified - | - |
| 20-20-105-030-0000 | 1301 W 63RD ST | Owned by City - | C1-2 | 16 WEST ENGLEWOOD | Unverified - | - |
| 20-20-211-001-0000 | 6401 S CARPENTER ST | Owned by City - | RS-3 | 16 ENGLEWOOD | Unverified - | = |
| 20-20-217-016-0000 | 6537 S MAY ST 6601 S ASHLAND AVE | Owned by City - | RS-3 | 16 ENGLEWOOD 16 WEST ENGLEWOOD | Unverified - Unverified - | - |
| 20-20-116-001-0000 20-20-116-006-0000 | 6627 S ASHLAND AVE | Owned by City - | B3-2 B3-2 | 16 WEST ENGLEWOOD | Unverified - | - |
| | | Owned by City - Owned by City - | RS-3 | | | - |
| 20-19-112-029-0000 20-20-302-033-0000 | 6416 S HOYNE AVE 6726 S BISHOP ST | | RS-3 RS-3 | 16 WEST ENGLEWOOD 16 WEST ENGLEWOOD | Unverified - Unverified - | - |
| 20-20-302-033-0000 | 1053 W 63RD ST | Owned by City - Owned by City - | RS-3 C1-2 | 16 ENGLEWOOD | Unverified - | - |
| 20-20-202-003-0000 | 5610 S ADA ST | Owned by City - | RS-3 | 16 WEST ENGLEWOOD | Verified - | 9/30/2015 - |
| 20-07-408-010-0000 | 5223 S DAMEN AVE | Owned by City - | RS-3 | 16 NEW CITY | Unverified - | 3/30/2013 - |
| 20-17-406-035-0000 | 5930 S GREEN ST | Owned by City - | RS-3 | 16 ENGLEWOOD | Unverified - | - |
| | | | | | | - |
| 20-16-308-033-0000 20-07-415-037-0000 | 6044 S UNION AVE 5238 S ASHLAND AVE | Owned by City - Owned by City - | RS-3 C1-2 | 16 ENGLEWOOD 16 NEW CITY | Unverified - Unverified - | - |
| 20-07-416-014-0000 | 5337 S DAMEN AVE | Owned by City - | C1-2 RS-3 | 16 NEW CITY | Unverified - | - |
| 20-07-416-014-0000 | 5326 S WINCHESTER AVE | Owned by City - | RS-3 | 16 NEW CITY | Unverified - | - |
| 20-07-410-032-0000 | 5137 S PAULINA ST | Owned by City - | RS-3 | 16 NEW CITY | Unverified - | - |
| 20-17-424-039-0000 | 1134 W 63RD ST | Owned by City - | C1-2 | 16 ENGLEWOOD | Verified | 9/27/1991 - |
| 20-17-415-035-0000 | 6039 S GREEN ST | Owned by City - | RS-3 | 16 ENGLEWOOD | Unverified - | -, -, -, - |
| 20-17-407-024-0000 | 5918 S HALSTED ST | Owned by City - | B2-2 | 16 ENGLEWOOD | Unverified - | = |
| 20-17-423-071-0000 | 807 W 61ST ST | Owned by City - | B2-2 | 16 ENGLEWOOD | Unverified - | = |
| 20-17-410-008-0000 | 6027 S ABERDEEN ST | Owned by City - | RS-3 | 16 ENGLEWOOD | Partially Verified - | - |
| 20-17-431-004-0000 | 6221 S GREEN ST | Owned by City - | C1-3 | 16 ENGLEWOOD | Unverified - | = |
| 20-17-406-005-0000 | 5911 S PEORIA ST | Owned by City - | RS-3 | 16 ENGLEWOOD | Unverified - | = |
| 20-16-307-025-0000 | 722 W 60TH PL | Owned by City - | RS-3 | 16 ENGLEWOOD | Unverified - | - |
| 20-16-300-040-0000 | 740 W 60TH ST | Owned by City - | B2-2 | 16 ENGLEWOOD | Unverified - | - |
| 20-16-300-014-0000 | 5937 S HALSTED ST | Owned by City - | B2-2 | 16 ENGLEWOOD | Unverified - | - |
| | | | RS-3 | 16 ENGLEWOOD | Unverified - | _ |
| 20-17-405-035-0000 | 5930 S PEORIA ST | Owned by City - | 173-3 | 10 LINGLEWOOD | Olivernicu | |
| 20-17-405-035-0000 20-19-406-014-0000 | 5930 S PEORIA ST 6727 S PAULINA ST | Owned by City - Owned by City - | RS-3 | 16 WEST ENGLEWOOD | Unverified - | - |
| | | | | | | - - |
| 20-19-406-014-0000 | 6727 S PAULINA ST | Owned by City - | RS-3 | 16 WEST ENGLEWOOD | Unverified - | - - - |

| 20-17-423-043-0000 | 6120 S HALSTED ST | Owned by City - | B2-2 | 16 ENGLEWOOD | Unverified | - |
|--------------------|-----------------------|-----------------|---------|-------------------|--------------------|---------------|
| 20-17-423-042-0000 | 6118 S HALSTED ST | Owned by City - | B2-2 | 16 ENGLEWOOD | Unverified | |
| 20-16-315-102-0000 | 6117 S HALSTED ST | Owned by City - | B2-2 | 16 ENGLEWOOD | Unverified | |
| 20-16-315-089-0000 | 751 W 61ST ST | Owned by City - | B2-2 | 16 ENGLEWOOD | Unverified | _ |
| 20-07-308-038-0000 | 2019 W 52ND ST | Owned by City - | RS-3 | 16 NEW CITY | Unverified | _ |
| 20-17-218-038-0000 | 5736 S CARPENTER ST | Owned by City - | RS-3 | 16 ENGLEWOOD | Verified | 8/17/1992 - |
| 20-17-408-011-0000 | | | B1-1 | 16 ENGLEWOOD | Verified | |
| | 6029 S RACINE AVE | | | | | 5/19/2006 - |
| 20-17-430-005-0000 | 6204 S GREEN ST | Owned by City Y | C1-3 | 16 ENGLEWOOD | Unverified | - |
| 20-16-318-012-0000 | 725 W 61ST PL | Owned by City - | RS-3 | 16 ENGLEWOOD | Partially Verified | - |
| 20-16-318-021-0000 | 725 W 61ST PL | Owned by City - | RS-3 | 16 ENGLEWOOD | Partially Verified | - |
| 20-16-308-001-0000 | 6031 S HALSTED ST | Owned by City - | B2-2 | 16 ENGLEWOOD | Partially Verified | - |
| 20-16-300-007-0000 | 5915 S HALSTED ST | Owned by City - | B2-2 | 16 ENGLEWOOD | Partially Verified | - |
| 20-17-116-035-0000 | 5738 S JUSTINE ST | Owned by City - | RS-3 | 16 WEST ENGLEWOOD | Verified | 3/17/1988 - |
| 20-20-408-009-0000 | 6821 S RACINE AVE | Owned by City - | RS-3 | 16 ENGLEWOOD | Verified | 10/22/1979 - |
| 20-17-128-006-0000 | 5831 S LOOMIS BLVD | Owned by City - | M1-1 | 16 WEST ENGLEWOOD | Unverified | - |
| 20-17-128-012-0000 | 1350 W 59TH ST | Owned by City - | M1-1 | 16 WEST ENGLEWOOD | Unverified | |
| | | | | | Unverified | |
| 20-17-229-006-0000 | 5819 S SANGAMON ST | Owned by City - | RS-3 | 16 ENGLEWOOD | | - |
| 20-17-231-006-0000 | 5841 S GREEN ST | Owned by City - | M1-1 | 16 ENGLEWOOD | Unverified | - |
| 20-18-222-001-0000 | 5701 S PAULINA ST | Owned by City - | RS-3 | 16 WEST ENGLEWOOD | Unverified | - |
| 20-17-304-023-0000 | 5947 S LOOMIS BLVD | Owned by City - | RS-3 | 16 WEST ENGLEWOOD | Unverified | - |
| 20-17-321-034-0000 | 6120 S THROOP ST | Owned by City - | RS-3 | 16 WEST ENGLEWOOD | Unverified | - |
| 20-17-108-020-0000 | 5651 S ASHLAND AVE | Owned by City - | B3-2 | 16 WEST ENGLEWOOD | Unverified | - |
| 20-17-305-005-0000 | 1315 W 59TH ST | Owned by City - | C1-1 | 16 WEST ENGLEWOOD | Unverified | _ |
| 20-17-307-038-0000 | 5944 S RACINE AVE | Owned by City - | C1-1 | 16 WEST ENGLEWOOD | Unverified | _ |
| 20-17-311-006-0000 | 6002 S BISHOP ST | Owned by City - | RS-3 | 16 WEST ENGLEWOOD | Unverified | |
| | | | RS-3 | | | |
| 20-17-426-001-0000 | 6201 S ABERDEEN ST | Owned by City - | | 16 ENGLEWOOD | Unverified | - |
| 20-17-426-015-0000 | 6239 S ABERDEEN ST | Owned by City - | RS-3 | 16 ENGLEWOOD | Unverified | - |
| 20-17-330-003-0000 | 6205 S ADA ST | Owned by City - | RT-4 | 16 WEST ENGLEWOOD | Unverified | - |
| 20-17-115-043-0000 | 5648 S RACINE AVE | Owned by City - | B1-1 | 16 WEST ENGLEWOOD | Unverified | |
| 20-17-401-010-0000 | 1105 W 59TH ST | Owned by City - | B3-1 | 16 ENGLEWOOD | Unverified | |
| 20-07-418-005-0000 | 5313 S WOLCOTT AVE | Owned by City - | RS-3 | 16 NEW CITY | Unverified | |
| 20-07-410-033-0000 | 5228 S HONORE ST | Owned by City - | RS-3 | 16 NEW CITY | Unverified | - |
| 20-17-212-007-0000 | 5619 S MORGAN ST | Owned by City - | RS-3 | 16 ENGLEWOOD | Unverified | _ |
| 20-20-102-039-0000 | 6344 S BISHOP ST | Owned by City - | RS-3 | 16 WEST ENGLEWOOD | Unverified | _ |
| | 1319 W 63RD ST | | | 16 WEST ENGLEWOOD | | - |
| 20-20-105-003-0000 | | Owned by City - | C1-2 | | Unverified | - |
| 20-20-210-018-0000 | 6453 S ABERDEEN ST | Owned by City - | RS-3 | 16 ENGLEWOOD | Unverified | - |
| 20-20-211-024-0000 | 6400 S MORGAN ST | Owned by City - | RS-3 | 16 ENGLEWOOD | Unverified | - |
| 20-20-107-003-0000 | 1221 W 63RD ST | Owned by City - | C1-2 | 16 WEST ENGLEWOOD | Unverified | - |
| 20-20-114-028-0000 | 6510 S BISHOP ST | Owned by City - | RS-3 | 16 WEST ENGLEWOOD | Unverified | |
| 20-20-116-002-0000 | 6609 S ASHLAND AVE | Owned by City - | B3-2 | 16 WEST ENGLEWOOD | Unverified | _ |
| 20-19-106-023-0000 | 6345 S HOYNE AVE | Owned by City - | RS-3 | 16 WEST ENGLEWOOD | Unverified | |
| 20-20-301-024-0000 | 6747 S JUSTINE ST | Owned by City - | RS-3 | 16 WEST ENGLEWOOD | Unverified | |
| 20-20-302-015-0000 | | | RS-3 | 16 WEST ENGLEWOOD | Unverified | |
| | 6725 S LAFLIN ST | Owned by City - | | | | |
| 20-20-101-031-0000 | 6324 S LAFLIN ST | Owned by City - | RS-3 | 16 WEST ENGLEWOOD | Unverified | - |
| 20-07-402-007-0000 | 1841 W 51ST ST | Owned by City - | B3-1 | 16 NEW CITY | Unverified | - |
| 20-07-415-024-0000 | 5200 S ASHLAND AVE | Owned by City - | C1-2 | 16 NEW CITY | Unverified | - |
| 20-07-405-008-0000 | 5125 S HERMITAGE AVE | Owned by City - | RS-3 | 16 NEW CITY | Unverified | - |
| 20-17-423-064-0000 | 807 W 61ST ST | Owned by City - | B2-2 | 16 ENGLEWOOD | Unverified | |
| 20-17-431-005-0000 | 6223 S GREEN ST | Owned by City - | C1-3 | 16 ENGLEWOOD | Unverified | |
| 20-17-431-003-0000 | 6219 S GREEN ST | Owned by City - | C1-3 | 16 ENGLEWOOD | Unverified | _ |
| 20-17-406-051-0000 | 853 W 59TH ST | Owned by City - | C1-1 | 16 ENGLEWOOD | Verified | 1/27/2000 - |
| 20-16-300-003-0000 | 5905 S HALSTED ST | Owned by City - | B2-2 | 16 ENGLEWOOD | Unverified | -,, |
| 20-16-307-003-0000 | 6015 S HALSTED ST | Owned by City - | B2-2 | 16 ENGLEWOOD | Unverified | |
| | | | | | | |
| 20-17-412-006-0000 | 6013 S MORGAN ST | Owned by city | RS-3 | 16 ENGLEWOOD | Unverified | - |
| 20-17-404-021-0000 | 5947 S MORGAN ST | Owned by City - | RS-3 | 16 ENGLEWOOD | Unverified | |
| 20-16-300-039-0000 | 740 W 60TH ST | Owned by City - | B2-2 | 16 ENGLEWOOD | Verified | 12/11/1986 - |
| 20-16-300-019-0000 | 5951 S HALSTED ST | Owned by City - | B2-2 | 16 ENGLEWOOD | Unverified | - |
| 20-16-300-015-0000 | 5941 S HALSTED ST | Owned by City - | B2-2 | 16 ENGLEWOOD | Unverified | - |
| 20-17-421-043-0000 | 6122 S PEORIA ST | Owned by City - | PD 74 | 16 ENGLEWOOD | Unverified | - |
| 20-16-315-106-0000 | 6125 S HALSTED ST | Owned by City - | B2-2 | 16 ENGLEWOOD | Unverified | - |
| 20-16-315-100-0000 | 751 W 61ST ST | Owned by City - | B2-2 | 16 ENGLEWOOD | Unverified | |
| 20-16-315-088-0000 | 751 W 61ST ST | Owned by City - | B2-2 | 16 ENGLEWOOD | Unverified | - |
| 20-16-315-092-0000 | 751 W 61ST ST | Owned by City - | B2-2 | 16 ENGLEWOOD | Unverified | _ |
| 20-17-423-074-0000 | 807 W 61ST ST | Owned by City - | B2-2 | 16 ENGLEWOOD | Unverified | |
| | | | B2-2 | | | |
| 20-16-315-091-0000 | 751 W 61ST ST | Owned by City - | | 16 ENGLEWOOD | Unverified | |
| 20-17-101-014-0000 | 5531 S JUSTINE ST | Owned by City - | RS-3 | 16 WEST ENGLEWOOD | Verified | 10/3/1995 - |
| 20-17-423-056-0000 | 806 W 63RD ST | Owned by City - | PD 1227 | 16 ENGLEWOOD | Verified | 1/30/2008 - |
| 20-17-423-068-0000 | 807 W 61ST ST | Owned by City - | B2-2 | 16 ENGLEWOOD | Partially Verified | 1/18/2005 - |
| 20-17-401-011-0000 | 1101 W 59TH ST | Owned by City - | B3-1 | 16 ENGLEWOOD | Verified | 2/13/2002 - |
| 20-17-414-011-0000 | 6023 S PEORIA ST | Owned by City - | RS-3 | 16 ENGLEWOOD | Partially Verified | - |
| 20-17-414-004-0000 | 6009 S PEORIA ST | Owned by City - | RS-3 | 16 ENGLEWOOD | Partially Verified | |
| 20-17-405-046-0000 | 5958 S PEORIA ST | Owned by City - | RS-3 | 16 ENGLEWOOD | Partially Verified | |
| 20-17-406-046-0000 | 5950 S GREEN ST | Owned by City - | RS-3 | 16 ENGLEWOOD | Partially Verified | |
| 20-16-300-041-0000 | 736 W 60TH ST | Owned by City - | B2-2 | 16 ENGLEWOOD | Partially Verified | _ |
| 20-17-423-012-0000 | 6135 S GREEN ST | | C1-2 | 16 ENGLEWOOD | Partially Verified | _ |
| | | | | | | - |
| 20-16-318-009-0000 | 725 W 61ST PL | Owned by City - | RS-3 | 16 ENGLEWOOD | Partially Verified | - |
| 20-16-318-014-0000 | 725 W 61ST PL | Owned by City - | RS-3 | 16 ENGLEWOOD | Partially Verified | - |
| 20-16-318-017-0000 | 725 W 61ST PL | Owned by City - | RS-3 | 16 ENGLEWOOD | Partially Verified | - |
| 20-17-423-052-0000 | 806 W 63RD ST | Owned by City - | PD 1227 | 16 ENGLEWOOD | Partially Verified | |
| 20-16-318-018-0000 | 725 W 61ST PL | Owned by City - | RS-3 | 16 ENGLEWOOD | Partially Verified | |
| 20-17-423-047-0000 | 6128 S HALSTED ST | Owned by City - | B2-2 | 16 ENGLEWOOD | Partially Verified | _ |
| 20-16-315-067-0000 | 626 W 61ST PL | Owned by City - | RS-3 | 16 ENGLEWOOD | Partially Verified | _ |
| 20-07-305-011-0000 | 5160 S HOYNE AVE | | RS-3 | 16 NEW CITY | Verified | 7/25/2007 - |
| | | | | | | - //25/2007 - |
| 20-16-309-029-0000 | 640 W 61ST ST | Owned by City - | RS-3 | 16 ENGLEWOOD | Partially Verified | |
| 20-17-101-017-0000 | 5537 S JUSTINE ST | Owned by City - | RS-3 | 16 WEST ENGLEWOOD | Verified | 3/2/2006 - |
| 20-17-417-036-0000 | 6150 S ABERDEEN ST | Owned by City - | RS-3 | 16 ENGLEWOOD | Verified | 7/23/1980 - |
| 20-18-215-029-0000 | 5618 S ASHLAND AVE | Owned by City - | B3-2 | 16 WEST ENGLEWOOD | Unverified | - |
| 20-17-128-009-0000 | 5944 S ADA ST | Owned by City - | RS-3 | 16 WEST ENGLEWOOD | Unverified | |
| 20-17-230-030-0000 | 840 W 59TH ST | Owned by City - | C1-1 | 16 ENGLEWOOD | Unverified | |
| 20-17-417-039-0000 | 6158 S ABERDEEN ST | Owned by City - | RS-3 | 16 ENGLEWOOD | Unverified | |
| 20-17-305-002-0000 | 1321 W 59TH ST | Owned by City - | C1-1 | 16 WEST ENGLEWOOD | Unverified | _ |
| 20-17-100-004-0000 | 5517 S ASHLAND AVE | Owned by City - | B3-2 | 16 WEST ENGLEWOOD | Unverified | = = |
| 20-17-325-022-0000 | 6216 S JUSTINE ST | Owned by City - | RS-3 | 16 WEST ENGLEWOOD | Unverified | _ |
| 20-17-305-004-0000 | 1317 W 59TH ST | Owned by City - | C1-1 | 16 WEST ENGLEWOOD | Unverified | _ |
| | | | RS-3 | | | - |
| 20-17-305-022-0000 | 5941 S ADA ST | Owned by City - | | 16 WEST ENGLEWOOD | Unverified | - |
| 20-17-426-013-0000 | 6235 S ABERDEEN ST | Owned by City - | RS-3 | 16 ENGLEWOOD | Unverified | - |
| 20-17-116-005-0000 | 5717 S ASHLAND AVE | Owned by City - | PD 1142 | 16 WEST ENGLEWOOD | Unverified | - |
| 20-17-116-006-0000 | 5719 S ASHLAND AVE | Owned by City - | PD 1142 | 16 WEST ENGLEWOOD | Unverified | - |
| 20-17-401-002-0000 | 1121 W 59TH ST | Owned by City - | B3-1 | 16 ENGLEWOOD | Unverified | |
| 20-17-403-007-0000 | 1005 W 59TH ST | Owned by City - | B3-1 | 16 ENGLEWOOD | Unverified | |
| | | | | | | |
| 20-07-409-016-0000 | 5239 S WINCHESTER AVE | Owned by City - | RS-3 | 16 NEW CITY | Unverified | |

| 20-07-410-035-0000 | | | | | | |
|--------------------------------------------------------------------------------------------------------------------------------------------------------------------------------------------------------------------------------------------------------------------------------------------------------------------------------------------------------------------------------------------------------------------------------------------------------------------------------------------------------------------------------------------------------------------------------------------------------------------------------------------------------------------------------------------------------------------------------------------------------------------------------------------------------------------------------------------------------------------------------------------------------------------------------------------------------------------------------------------------------------------------------------------------------------------------------------------------------------------------------------------------------------------------------------------------------------------------------------------------------------------------------------------------------------------------------------------------------------------------------------------------------------------------------------------------------------------------------------------------------------------------------------------------------------------------------------------------------------------------------------------------------------------------------------------------------------------------------------------------------------------------------------------------------------------------------------------------------------------------------------------------------------------------------------------------------------------------------------------------------------------------------------------------------------------------------------------------------------------------------|--------------------------------------------------------------------------------------------------------------------------------------------------------------------------------------------------------------------------------------------------------------------------------------------------------------------------------------------------------------------------------------------------------------------------------------------------------------------------------------------------------------------------------------------------------------------------------------------------------------------------------------------------------------------------------------------------------------------------------------------------------------------------------------------------------------------------------------------------------------------------------------------------------------------------------------------------------------------------------------------------------------------------------------------------------------------------------------------------------------------------------------------------------------------------------------------------------------------------------------------------------------------------------------------------------------------------------------------------------------------------------------------------------------------------------------------------------------------------------------------------------------------------------------------------------------------------------------------------------------------------------------------------------------------------------------------------------------------------------------------------------------------------------------------------------------------------------------------------------------------------------------------------------------------------------------------------------------------------------------------------------------------------------------------------------------------------------------------------------------------------------|---------------------------------------------------------------------------------------------------------------------------------------------------------------------------------------------------------------------------------------------------------------------------------------------------------------------------------------------------------------------------------------------------------------------------------------------------------------------------------------------------------------------------------------------------------------------------------------------------------------------------------------------------------------------------------------------------------------------------------------------------------------------------------------------------------------------------------------------------------------------------------------------------------------------------------------------------------------------------------------------------------------------------------------------------------------------------------------------------------------------------------------------------------------------------------------------------------------------------------------------------------------------------------------------------------------------------|--------------------------------------------------------------------------------------------------------------------------------------------------------------------------|--------------------------------------------------------------------------------------------------------------------------------------------------------------------------------------------------------------------------------------------------------------------------------------------------------------------------------------------------------------------------------------------------------------------------------------------------------------------------------------------------------------------------------------------------------------------------------------------------------------------------------------------------------------------------------------------------------------------------------------------------------------------------------------------------------------------------------------------------------------------------------------------------------------------------------------------------------------------------------------------------------------------------------------------------------------------------------------------------------------------------------------------------------------------------------------------------------------------------------------------------------------------------------------------------------------------------------------------------------------------------------------------------------------------------------------------------------------------------------------------------------------------------------------------------------------------------------------------------------------------------------------------------------------------------------------------------------------------------------------------------------------------------------------------------------------------------------------------------------------------------------------------------------------------------------------------------------------------------------------------------------------------------------------------------------------------------------------------------------------------------------|------------------------------------------------------------------------------------------------------------------------------------------------------------------------------------------------------------------------------------------------------------------------------------------------------------------------------------------------------------------------------------------------------------------------------------------------------------------------------------------------------------------------------------------------------------------------------------------------------------------------------------------------------------------------------------------------------------------------------------------------------------------------------------------------------------------------------------------------------------------------------------------------------|-----------------------------------------|
| | 5232 S HONORE ST | Owned by City - | RS-3 | 16 NEW CITY | Unverified | - |
| 20-19-112-040-0000 | 6442 S HOYNE AVE | Owned by City - | RS-3 | 16 WEST ENGLEWOOD | Verified | 8/31/2017 - |
| 20-07-303-036-0000 | 5124 S DAMEN AVE | Owned by City - | B3-1 | 16 NEW CITY | Verified | 6/14/2004 - |
| 20-08-308-005-0000 20-17-226-039-0000 | 5209 S ASHLAND AVE 1038 W 59TH ST | Owned by City - Owned by City - | C1-2 B3-1 | 16 NEW CITY 16 ENGLEWOOD | Unverified Unverified | Ī |
| 19-13-225-035-0000 | 2512 W 59TH ST | Owned by City - | B3-1 | 16 GAGE PARK | Verified | 6/24/2008 - |
| 20-17-212-017-0000 | 5645 S MORGAN ST | Owned by City - | RS-3 | 16 ENGLEWOOD | Unverified | |
| 20-08-301-010-0000 | 1503 W 51ST ST | Owned by City - | B3-2 | 16 NEW CITY | Unverified | |
| 20-19-313-016-0000 | 2216 W 69TH ST | Owned by City - | M1-1 | 16 CHICAGO LAWN | Unverified | |
| 20-19-404-025-0000 | 6740 S HERMITAGE AVE | Owned by City - | RS-3 | 16 WEST ENGLEWOOD | Unverified | |
| 20-20-400-008-0000 | 6717 S RACINE AVE | Owned by City - | RS-3 | 16 ENGLEWOOD | Unverified | |
| 20-20-105-002-0000 | 1321 W 63RD ST | Owned by City - | C1-2 | 16 WEST ENGLEWOOD | Unverified | |
| 20-20-308-034-0000 | 1552 W 69TH ST | Owned by City - | B3-1 | 16 WEST ENGLEWOOD | Unverified | |
| 20-20-309-013-0000 | 6831 S JUSTINE ST | Owned by City - | RS-3 | 16 WEST ENGLEWOOD | Unverified | |
| 20-20-108-013-0000 | 6435 S ASHLAND AVE | Owned by City - Owned by City - | C1-2 RS-3 | 16 WEST ENGLEWOOD | Unverified | - |
| 20-20-409-032-0000 20-20-410-039-0000 | 6826 S ABERDEEN ST 1040 W 69TH ST | Owned by City - Owned by City - | RS-3 | 16 ENGLEWOOD 16 ENGLEWOOD | Unverified Unverified | - |
| 20-20-410-035-0000 | 6502 S LAFLIN ST | Owned by City - | RS-3 | 16 WEST ENGLEWOOD | Unverified | |
| 20-19-112-026-0000 | 6408 S HOYNE AVE | Owned by City - | RS-3 | 16 WEST ENGLEWOOD | Unverified | |
| 20-17-407-020-0000 | 5900 S HALSTED ST | Owned by City - | B2-2 | 16 ENGLEWOOD | Unverified | _ |
| 20-17-407-027-0000 | 5938 S HALSTED ST | Owned by City - | B2-2 | 16 ENGLEWOOD | Verified | 9/27/1990 - |
| 20-17-423-072-0000 | 807 W 61ST ST | Owned by City - | B2-2 | 16 ENGLEWOOD | Unverified | |
| 20-16-300-030-0000 | 5924 S EMERALD AVE | Owned by City - | RS-3 | 16 ENGLEWOOD | Unverified | |
| 20-16-300-002-0000 | 5903 S HALSTED ST | Owned by City - | B2-2 | 16 ENGLEWOOD | Unverified | |
| 20-16-300-001-0000 | 5901 S HALSTED ST | Owned by City - | B2-2 | 16 ENGLEWOOD | Verified | 5/2/2005 - |
| 20-16-300-005-0000 | 5911 S HALSTED ST | Owned by City - | B2-2 | 16 ENGLEWOOD | Unverified | |
| 20-17-404-022-0000 | 5951 S MORGAN ST | Owned by City - | RS-3 | 16 ENGLEWOOD | Unverified | - |
| 20-17-407-030-0000 | 5944 S HALSTED ST | Owned by City - | B2-2 | 16 ENGLEWOOD | Unverified | |
| 20-16-300-010-0000 20-20-214-024-0000 | 5925 S HALSTED ST 6428 S GREEN ST | Owned by City - Owned by City - | B2-2 RT-4 | 16 ENGLEWOOD 16 ENGLEWOOD | Verified Unverified | 6/7/2005 - |
| 20-16-318-085-0000 | 6125 S HALSTED ST | Owned by City - | B2-2 | 16 ENGLEWOOD | Unverified | |
| 20-17-421-044-0000 | 6122 S PEORIA ST | Owned by City - | PD 74 | 16 ENGLEWOOD | Unverified | _ |
| 20-17-423-041-0000 | 6151 S HALSTED ST | Owned by City - | PD 560 | 16 ENGLEWOOD | Unverified | _ |
| 20-16-315-096-0000 | 6113 S HALSTED ST | Owned by City - | B2-2 | 16 ENGLEWOOD | Unverified | _ |
| 20-17-423-070-0000 | 807 W 61ST ST | Owned by City - | B2-2 | 16 ENGLEWOOD | Unverified | - |
| 20-17-423-075-0000 | 807 W 61ST ST | Owned by City - | B2-2 | 16 ENGLEWOOD | Unverified | |
| 20-16-315-034-0000 | 627 W 61ST ST | Owned by City - | RS-3 | 16 ENGLEWOOD | Unverified | |
| 20-16-309-024-0000 | 656 W 61ST ST | Owned by City - | RS-3 | 16 ENGLEWOOD | Unverified | |
| 20-17-415-009-0000 | 6035 S GREEN ST | Owned by City - | RS-3 | 16 ENGLEWOOD | Verified | 7/28/1999 - |
| 20-17-123-044-0000 | 5756 S RACINE AVE | Owned by City - | B1-1 | 16 WEST ENGLEWOOD | Verified | 6/26/2002 - |
| 20-17-226-037-0000 | 1044 W 59TH ST | Owned by City - | B3-1 | 16 ENGLEWOOD | Verified | 12/29/1999 - |
| 20-16-307-035-0000 | 714 W 60TH PL | Owned by City - | RS-3 B3-2 | 16 ENGLEWOOD | Partially Verified | |
| 20-17-208-006-0000 20-17-400-005-0000 | 5613 S RACINE AVE 1147 W 59TH ST | Owned by City - Owned by City - | B3-2 B3-1 | 16 ENGLEWOOD 16 ENGLEWOOD | Verified Verified | 5/13/2002 - 3/26/1991 - |
| 20-16-318-011-0000 | 725 W 61ST PL | Owned by City - | RS-3 | 16 ENGLEWOOD | | |
| 20-17-421-030-0000 | 6128 S PEORIA ST | Owned by City - | C1-2 | 16 ENGLEWOOD | Partially Verified | _ |
| 20-16-309-041-0000 | 612 W 61ST ST | Owned by City - | RS-3 | 16 ENGLEWOOD | Partially Verified | _ |
| 20-19-305-015-0000 | 2110 W 67TH PL | Owned by City - | RS-2 | 16 WEST ENGLEWOOD | Verified | 5/22/1995 - |
| 20-17-308-019-0000 | 6000 S JUSTINE ST | Owned by City - | RS-3 | 16 WEST ENGLEWOOD | Verified | 5/23/2001 - |
| 20-07-406-020-0000 | 5149 S PAULINA ST | Owned by City - | RS-3 | 16 NEW CITY | Verified | 12/6/2000 - |
| 20-17-222-004-0000 | 5715 S PEORIA ST | Owned by City - | RS-3 | 16 ENGLEWOOD | Unverified | |
| 20 10 105 020 0000 | 6344 S HOYNE AVE | | RS-3 | 16 WEST ENGLEWOOD | Verified | 1/1/1985 - |
| 20-19-105-039-0000 | | Owned by City - | | | | |
| 20-17-317-038-0000 | 1516 W 62ND ST | Owned by City - | RS-3 | 16 WEST ENGLEWOOD | Unverified | |
| 20-17-317-038-0000 20-17-320-047-0000 | 1516 W 62ND ST 6156 S ADA ST | Owned by City - Owned by City - | RS-3 RT-4 | 16 WEST ENGLEWOOD 16 WEST ENGLEWOOD | Unverified Unverified | |
| 20-17-317-038-0000 20-17-320-047-0000 20-17-123-045-0000 | 1516 W 62ND ST 6156 S ADA ST 5758 S RACINE AVE | Owned by City - Owned by City - Owned by City - | RS-3 RT-4 B1-1 | 16 WEST ENGLEWOOD 16 WEST ENGLEWOOD 16 WEST ENGLEWOOD | Unverified Unverified Unverified | - · · · · · · · · · · · · · · · · · · · |
| 20-17-317-038-0000 20-17-320-047-0000 20-17-123-045-0000 20-18-215-028-0000 | 1516 W 62ND ST 6156 S ADA ST 5758 S RACINE AVE 5616 S ASHLAND AVE | Owned by City - Owned by City - Owned by City - Owned by City - | RS-3 RT-4 B1-1 B3-2 | 16 WEST ENGLEWOOD 16 WEST ENGLEWOOD 16 WEST ENGLEWOOD 16 WEST ENGLEWOOD | Unverified Unverified Unverified Unverified | |
| 20-17-317-038-0000 20-17-320-047-0000 20-17-123-045-0000 20-18-215-028-0000 20-18-215-040-0000 | 1516 W 62ND ST 6156 S ADA ST 5758 S RACINE AVE 5616 S ASHLAND AVE 5650 S ASHLAND AVE | Owned by City - | RS-3 RT-4 B1-1 B3-2 B3-2 | 16 WEST ENGLEWOOD 16 WEST ENGLEWOOD 16 WEST ENGLEWOOD 16 WEST ENGLEWOOD 16 WEST ENGLEWOOD | Unverified Unverified Unverified Unverified Unverified | |
| 20-17-317-038-0000 20-17-320-047-0000 20-17-123-045-0000 20-18-215-028-0000 20-18-215-040-0000 20-18-215-042-0000 | 1516 W 62ND ST 6156 S ADA ST 5758 S RACINE AVE 5616 S ASHLAND AVE 5650 S ASHLAND AVE 5656 S ASHLAND AVE | Owned by City | RS-3 RT-4 B1-1 B3-2 B3-2 B3-2 | 16 WEST ENGLEWOOD 16 WEST ENGLEWOOD 16 WEST ENGLEWOOD 16 WEST ENGLEWOOD 16 WEST ENGLEWOOD 16 WEST ENGLEWOOD | Unverified Unverified Unverified Unverified Unverified Unverified | |
| 20-17-317-038-0000 20-17-320-047-0000 20-17-123-045-0000 20-18-215-028-0000 20-18-215-040-0000 | 1516 W 62ND ST 6156 S ADA ST 5758 S RACINE AVE 5616 S ASHLAND AVE 5650 S ASHLAND AVE | Owned by City | RS-3 RT-4 B1-1 B3-2 B3-2 | 16 WEST ENGLEWOOD 16 WEST ENGLEWOOD 16 WEST ENGLEWOOD 16 WEST ENGLEWOOD 16 WEST ENGLEWOOD | Unverified Unverified Unverified Unverified Unverified | |
| 20-17-317-038-0000 20-17-320-047-0000 20-17-123-045-0000 20-18-215-028-0000 20-18-215-040-0000 20-18-215-042-0000 20-17-128-005-0000 | 1516 W 62ND ST 6156 S ADA ST 5758 S RACINE AVE 5616 S ASHLAND AVE 5650 S ASHLAND AVE 5656 S ASHLAND AVE 5656 S ASHLAND AVE 5829 S LOOMIS BLVD | Owned by City | RS-3 RT-4 B1-1 B3-2 B3-2 B3-2 M1-1 | 16 WEST ENGLEWOOD | Unverified Unverified Unverified Unverified Unverified Unverified Unverified | |
| 20-17-317-038-0000 20-17-320-047-0000 20-17-123-045-0000 20-18-215-028-0000 20-18-215-040-0000 20-18-215-042-0000 20-17-128-005-0000 20-17-128-015-0000 | 1516 W 62ND ST 6156 S ADA ST 5758 S RACINE AVE 5616 S ASHLAND AVE 5650 S ASHLAND AVE 5656 S ASHLAND AVE 5829 S LOOMIS BLVD 1342 W 59TH ST | Owned by City | RS-3 RT-4 B1-1 B3-2 B3-2 B3-2 M1-1 M1-1 | 16 WEST ENGLEWOOD | Unverified Unverified Unverified Unverified Unverified Unverified Unverified Unverified Unverified | |
| 20-17-317-038-0000 20-17-320-047-0000 20-18-215-045-0000 20-18-215-028-0000 20-18-215-042-0000 20-18-215-042-0000 20-17-128-015-0000 20-17-128-015-0000 20-17-147-038-0000 | 1516 W 62ND ST 6156 S ADA ST 5758 S RACINE AVE 5616 S ASHLAND AVE 5650 S ASHLAND AVE 5656 S ASHLAND AVE 5829 S LOOMIS BLVD 1342 W 59TH ST 6154 S ABERDEEN ST 5900 S BISHOP ST 1325 W 59TH ST | Owned by City | RS-3 RT-4 B1-1 B3-2 B3-2 B3-2 M1-1 M1-1 RS-3 | 16 WEST ENGLEWOOD 16 ENGLEWOOD 16 ENGLEWOOD 16 ENGLEWOOD 16 WEST ENGLEWOOD 16 WEST ENGLEWOOD | Unverified | |
| 20-17-317-038-0000 20-17-320-047-0000 20-18-215-045-0000 20-18-215-042-0000 20-18-215-042-0000 20-17-128-005-0000 20-17-128-015-0000 20-17-302-003-0000 20-17-302-003-0000 20-17-302-003-0000 20-17-312-012-0000 | 1516 W 62ND ST 6156 S ADA ST 5788 S RACINE AVE 5616 S ASHLAND AVE 5650 S ASHLAND AVE 5656 S ASHLAND AVE 5829 S LOOMIS BLVD 1342 W 59TH ST 5900 S BISHOP ST 1325 W 59TH ST 5841 S ADA ST | Owned by City | RS-3 RT-4 B1-1 B3-2 B3-2 M1-1 M1-1 RS-3 C1-1 C1-1 M1-1 | 16 WEST ENGLEWOOD 16 ENGLEWOOD 16 WEST ENGLEWOOD 16 WEST ENGLEWOOD 16 WEST ENGLEWOOD | Unverified | |
| 20-17-317-038-0000 20-17-320-047-0000 20-17-320-045-0000 20-18-215-028-0000 20-18-215-040-0000 20-18-215-040-0000 20-17-128-005-0000 20-17-128-005-0000 20-17-320-003-0000 20-17-305-001-0000 20-17-305-001-0000 20-17-115-015-0000 | 1516 W 62ND ST 6156 S ADA ST 5788 S RACINE AVE 5616 S ASHLAND AVE 5650 S ASHLAND AVE 5650 S ASHLAND AVE 5650 S ASHLAND AVE 5829 S LOOMIS BLVD 1342 W 59TH ST 6154 S ABRENEEN ST 5900 S BISHOP ST 1325 W 59TH ST 5841 S ADA ST 5635 S ELIZABETH ST | Owned by City | RS-3 RT-4 B1-1 B3-2 B3-2 M1-1 M1-1 RS-3 C1-1 C1-1 M1-1 RS-3 | 16 WEST ENGLEWOOD | Unverified | |
| 20-17-317-038-0000 20-17-320-047-0000 20-17-320-045-0000 20-18-215-028-0000 20-18-215-040-0000 20-18-215-040-0000 20-17-128-005-0000 20-17-128-015-0000 20-17-305-001-0000 20-17-305-001-0000 20-17-305-001-0000 20-17-315-0000 20-17-330-0000 20-17-330-000000 | 1516 W 62ND ST 6156 S ADA ST 5788 S RACINE AVE 5616 S ASHLAND AVE 5650 S ASHLAND AVE 5656 S ASHLAND AVE 5829 S LOOMIS BLVD 1342 W 59TH ST 6154 S ABERDEEN ST 5900 S BISHOP ST 1325 W 59TH ST 5841 S ADA ST 635 S ELIZABETH ST 6209 S ADA ST | Owned by City | RS-3 RT-4 B1-1 B3-2 B3-2 M1-1 M1-1 RS-3 C1-1 C1-1 M1-1 RS-3 RT-4 | 16 WEST ENGLEWOOD 16 ENGLEWOOD 16 ENGLEWOOD 16 WEST ENGLEWOOD | Unverified | |
| 20-17-327-038-0000 20-17-320-047-0000 20-18-215-045-0000 20-18-215-042-0000 20-18-215-042-0000 20-17-128-005-0000 20-17-128-015-0000 20-17-302-003-0000 20-17-302-003-0000 20-17-305-001-0000 20-17-315-015-0000 20-17-115-015-0000 20-17-115-015-0000 20-17-115-015-0000 20-17-116-009-0000 | 1516 W 62ND ST 6156 S ADA ST 5788 S RACINE AVE 5616 S ASHLAND AVE 5650 S ASHLAND AVE 5650 S ASHLAND AVE 5829 S LOOMIS BLVD 1342 W 59TH ST 5900 S BISHOP ST 1325 W 59TH ST 5841 S ADA ST 5633 S ELIZABETH ST 6209 S ADA ST 5727 S ASHLAND AVE | Owned by City | RS-3 RT-4 B1-1 B3-2 B3-2 B3-2 M1-1 M1-1 RS-3 C1-1 C1-1 M1-1 RS-3 RT-4 PD 1142 | 16 WEST ENGLEWOOD | Unverified | |
| 20-17-317-038-0000 20-17-320-047-0000 20-17-320-045-0000 20-18-215-028-0000 20-18-215-040-0000 20-18-215-040-0000 20-17-128-005-0000 20-17-128-005-0000 20-17-320-0000 20-17-305-001-0000 20-17-305-001-0000 20-17-305-001-0000 20-17-310-0000 20-17-310-0000 20-17-116-015-0000 20-17-116-015-0000 20-17-116-015-0000 | 1516 W 62ND ST 6156 S ADA ST 5788 S RACINE AVE 5616 S ASHLAND AVE 5650 S ASHLAND AVE 5650 S ASHLAND AVE 5650 S ASHLAND AVE 5829 S LOOMIS BLVD 1342 W 59TH ST 5145 A SABERDEEN ST 5900 S BISHOP ST 1325 W 59TH ST 5841 S ADA ST 5635 S ELIZABETH ST 6209 S ADA ST 5727 S ASHLAND AVE | Owned by City | RS-3 RT-4 B1-1 B3-2 B3-2 M1-1 M1-1 RS-3 C1-1 C1-1 M1-1 RS-3 RT-4 PD 1142 | 16 WEST ENGLEWOOD | Unverified | |
| 20-17-327-038-0000 20-17-320-047-0000 20-18-215-045-0000 20-18-215-042-0000 20-18-215-042-0000 20-17-128-005-0000 20-17-128-015-0000 20-17-302-003-0000 20-17-302-003-0000 20-17-315-015-0000 20-17-315-015-0000 20-17-115-015-0000 20-17-115-015-0000 20-17-115-015-0000 20-17-116-009-0000 | 1516 W 62ND ST 6156 S ADA ST 5788 S RACINE AVE 5616 S ASHLAND AVE 5650 S ASHLAND AVE 5650 S ASHLAND AVE 5829 S LOOMIS BLVD 1342 W 59TH ST 5900 S BISHOP ST 1325 W 59TH ST 5841 S ADA ST 5633 S ELIZABETH ST 6209 S ADA ST 5727 S ASHLAND AVE | Owned by City | RS-3 RT-4 B1-1 B3-2 B3-2 B3-2 M1-1 M1-1 RS-3 C1-1 C1-1 M1-1 RS-3 RT-4 PD 1142 | 16 WEST ENGLEWOOD | Unverified | |
| 20-17-317-038-0000 20-17-320-047-0000 20-17-320-045-0000 20-18-215-045-0000 20-18-215-040-0000 20-18-215-040-0000 20-17-128-005-0000 20-17-128-005-0000 20-17-128-015-0000 20-17-305-001-0000 20-17-305-001-0000 20-17-305-001-0000 20-17-315-015-0000 20-17-316-009-0000 20-17-116-013-0000 20-17-116-013-0000 20-17-116-009-0000 20-17-116-009-0000 20-17-116-0000 | 1516 W 62ND ST 6156 S ADA ST 5788 S RACINE AVE 5616 S ASHLAND AVE 5650 S ASHLAND AVE 5656 S ASHLAND AVE 5829 S LOOMIS BLVD 1342 W 59TH ST 6154 S ABERDEEN ST 5900 S BISHOP ST 1325 W 59TH ST 5841 S ADA ST 5633 S ELIZABETH ST 6209 S ADA ST 5727 S ASHLAND AVE 6731 S ASHLAND AVE 6011 S ABERDEEN ST | Owned by City | RS-3 RT-4 B1-1 B3-2 B3-2 B3-2 M1-1 M1-1 RS-3 C1-1 C1-1 M1-1 RS-3 RT-4 PD 1142 PD 1142 RS-3 | 16 WEST ENGLEWOOD | Unverified | |
| 20-17-317-038-0000 20-17-320-047-0000 20-18-215-045-0000 20-18-215-042-0000 20-18-215-042-0000 20-17-128-005-0000 20-17-128-015-0000 20-17-128-015-0000 20-17-302-003-0000 20-17-302-003-0000 20-17-315-015-0000 20-17-116-015-0000 20-17-116-015-0000 20-17-116-019-0000 20-17-116-019-0000 20-17-116-019-0000 20-17-116-019-0000 20-17-315-001-0000 | 1516 W 62ND ST 6156 S ADA ST 5788 S RACINE AVE 5616 S ASHLAND AVE 5650 S ASHLAND AVE 5650 S ASHLAND AVE 5829 S LOOMIS BLVD 1342 W 59TH ST 5900 S BISHOP ST 1325 W 59TH ST 5841 S ADA ST 5635 S ELIZABETH ST 6209 S ADA ST 5727 S ASHLAND AVE 5731 S ASHLAND AVE | Owned by City | RS-3 RT-4 B1-1 B3-2 B3-2 M1-1 M1-1 RS-3 C1-1 C1-1 M1-1 RS-3 RT-4 PD 1142 PD 1142 RS-3 RS-3 | 16 WEST ENGLEWOOD 16 STENGLEWOOD 16 WEST ENGLEWOOD 16 WEST ENGLEWOOD | Unverified | |
| 20-17-317-038-0000 20-17-320-047-0000 20-18-215-045-0000 20-18-215-042-0000 20-18-215-042-0000 20-17-128-005-0000 20-17-128-005-0000 20-17-138-005-0000 20-17-302-003-0000 20-17-302-003-0000 20-17-305-001-0000 20-17-315-015-0000 20-17-315-015-0000 20-17-315-015-0000 20-17-315-015-0000 20-17-315-015-0000 20-17-315-015-0000 20-17-315-015-0000 20-17-315-015-0000 20-17-315-015-0000 20-17-315-015-0000 20-17-315-015-0000 20-17-315-015-0000 20-17-315-015-0000 20-17-315-015-0000 20-17-315-015-0000 20-17-315-015-0000 20-17-315-015-0000 | 1516 W 62ND ST 6156 S ADA ST 5788 S RACINE AVE 5616 S ASHLAND AVE 5650 S ASHLAND AVE 5650 S ASHLAND AVE 5829 S LOOMIS BLVD 1342 W 59TH ST 6154 S ABERDEEN ST 5900 S BISHOP ST 1325 W 59TH ST 5841 S ADA ST 5635 S ELIZABETH ST 6209 S ADA ST 5727 S ASHLAND AVE 5731 S ASHLAND AVE 5731 S ASHLAND AVE 5731 S ASHLAND AVE 5731 S ASHLAND AVE 5756 S ABERDEEN ST 6201 S MARSHFIELD AVE 5956 S ABERDEEN ST 5753 S ASHLAND AVE | Owned by City | RS-3 RT-4 B1-1 B3-2 B3-2 M1-1 M1-1 RS-3 C1-1 M1-1 RS-3 RT-4 PD 1142 PD 1142 RS-3 RS-3 RS-3 RS-3 RS-3 | 16 WEST ENGLEWOOD 16 ENGLEWOOD 16 ENGLEWOOD | Unverified | |
| 20-17-317-038-0000 20-17-320-047-0000 20-17-320-047-0000 20-18-215-028-0000 20-18-215-040-0000 20-18-215-040-0000 20-17-128-005-0000 20-17-128-005-0000 20-17-305-001-0000 20-17-305-001-0000 20-17-305-001-0000 20-17-305-001-0000 20-17-310-0000 20-17-310-0000 20-17-310-0000 20-17-310-0000 20-17-310-0000 20-17-310-0000 20-17-315-001-0000 20-17-315-001-0000 20-17-315-001-0000 20-17-315-001-0000 20-17-315-001-0000 20-17-316-018-0000 20-17-316-018-0000 20-17-316-018-0000 20-17-316-018-0000 20-17-316-018-0000 | 1516 W 62ND ST 6156 S ADA ST 5758 S RACINE AVE 5616 S ASHLAND AVE 5650 S ASHLAND AVE 5650 S ASHLAND AVE 5650 S ASHLAND AVE 5629 S LOOMIS BLVD 1342 W 59TH ST 6145 A BRENDEN ST 5900 S BISHOP ST 1325 W 59TH ST 5841 S ADA ST 5635 S ELIZABETH ST 6209 S ADA ST 5727 S ASHLAND AVE 5731 S ASHLAND AVE 6011 S ABERDEEN ST 6011 S ELIZABETH ST 6012 S MEZIZABETH ST 6013 S ELIZABETH ST 6015 S ELIZABETH ST 5015 S ASHLAND AVE 5731 S ASHLAND AVE 5731 S ASHLAND AVE 5735 S ASHLAND AVE 5753 S ASHLAND AVE 5956 S ABERDEEN ST 5753 S ASHLAND AVE 5401 S WOLCOTT AVE | Owned by City | RS-3 RT-4 B1-1 B3-2 B3-2 M1-1 M1-1 RS-3 C1-1 C1-1 M1-1 RS-3 RT-4 PD 1142 RS-3 RS-3 RS-3 RS-3 RS-3 RS-3 RS-3 RS-3 | 16 WEST ENGLEWOOD | Unverified | |
| 20-17-317-038-0000 20-17-320-047-0000 20-18-215-045-0000 20-18-215-042-0000 20-18-215-042-0000 20-18-215-042-0000 20-17-128-015-0000 20-17-128-015-0000 20-17-302-003-0000 20-17-302-003-0000 20-17-302-003-0000 20-17-305-0000 20-17-115-015-0000 20-17-116-013-0000 20-17-315-010-0000 20-17-315-010-0000 20-17-315-010-0000 20-17-315-010-0000 20-17-315-01-0000 20-17-315-01-0000 20-17-315-01-0000 20-17-315-01-0000 20-17-315-01-0000 20-17-315-01-0000 20-17-315-01-0000 20-17-315-01-0000 20-17-315-01-0000 20-17-315-01-0000 20-17-315-01-0000 20-17-315-01-0000 20-17-315-01-0000 20-17-315-01-0000 20-17-315-01-0000 20-17-315-01-0000 20-17-315-01-0000 20-17-315-01-0000 | 1516 W 62ND ST 6156 S ADA ST 5758 S RACINE AVE 5616 S ASHLAND AVE 5650 S ASHLAND AVE 5650 S ASHLAND AVE 5829 S LOOMIS BLVD 1342 W 59TH ST 6154 S ABENDEEN ST 5900 S BISHOP ST 1325 W 59TH ST 5841 S ADA ST 5635 S ELIZABETH ST 6209 S ADA ST 5727 S ASHLAND AVE 5731 S ASHLAND AVE 5733 S ASHLAND AVE 5753 S ASHLAND AVE 5753 S ASHLAND AVE 5753 S ASHLAND AVE 5751 S W 63RD ST | Owned by City | RS-3 RT-4 B1-1 B3-2 B3-2 M1-1 M1-1 RS-3 C1-1 C1-1 M1-1 RS-3 RT-4 PD 1142 PD 1142 RS-3 RS-3 RS-3 RS-3 RS-3 RS-3 RS-3 RS-3 | 16 WEST ENGLEWOOD 16 NEW CITY 16 CHICAGO LAWN | Unverified | 11/10/1999 |
| 20-17-317-038-0000 20-17-320-047-0000 20-18-215-045-0000 20-18-215-042-0000 20-18-215-042-0000 20-18-215-042-0000 20-17-128-005-0000 20-17-128-005-0000 20-17-302-003-0000 20-17-302-003-0000 20-17-302-003-0000 20-17-315-015-0000 20-17-315-015-0000 20-17-315-015-0000 20-17-315-015-0000 20-17-315-015-0000 20-17-315-015-0000 20-17-315-015-0000 20-17-315-015-0000 20-17-316-015-0000 20-17-316-015-0000 20-17-316-015-0000 20-17-316-015-0000 20-17-316-015-0000 20-17-316-015-0000 20-17-316-015-0000 20-17-316-015-0000 20-17-316-015-0000 20-17-316-015-0000 20-17-316-015-0000 20-17-316-015-0000 20-17-316-015-0000 20-17-316-015-0000 20-17-316-015-0000 20-17-316-015-0000 20-17-316-015-0000 20-17-316-015-0000 | 1516 W 62ND ST 6156 S ADA ST 5788 S RACINE AVE 5616 S ASHLAND AVE 5650 S ASHLAND AVE 5650 S ASHLAND AVE 5829 S LOOMIS BLVD 1342 W 59TH ST 6154 S ABERDEEN ST 5900 S BISHOP ST 1325 W 59TH ST 5841 S ADA ST 5635 S ELIZABETH ST 6209 S ADA ST 5727 S ASHLAND AVE 5731 S ASHLAND AVE 5736 S ABERDEEN ST 6201 S MARSHFIELD AVE 5956 S ABERDEEN ST 5753 S ASHLAND AVE 5401 S WOLCOTT AVE 5401 S WOLCOTT AVE | Owned by City | RS-3 RT-4 B1-1 B3-2 B3-2 M1-1 M1-1 RS-3 C1-1 M1-1 RS-3 RT-4 PD 1142 PD 1142 RS-3 RS-3 RS-3 RS-3 RS-3 RS-3 RS-3 RS-3 | 16 WEST ENGLEWOOD | Unverified | |
| 20-17-317-038-0000 20-17-320-047-0000 20-18-215-028-0000 20-18-215-040-0000 20-18-215-040-0000 20-18-215-040-0000 20-17-128-005-0000 20-17-128-005-0000 20-17-128-005-0000 20-17-305-001-0000 20-17-305-001-0000 20-17-305-001-0000 20-17-305-001-0000 20-17-310-0000 20-17-310-0000 20-17-310-0000 20-17-310-0000 20-17-410-002-0000 20-17-410-002-0000 20-17-401-0046-0000 20-17-401-006-0000 20-17-401-001-0000 20-17-401-001-0000 20-17-401-001-0000 20-17-401-001-0000 20-17-401-001-0000 20-17-401-001-0000 20-17-401-001-0000 20-17-401-001-0000 20-17-401-001-0000 20-17-401-001-0000 | 1516 W 62ND ST 6156 S ADA ST 5758 S RACINE AVE 5616 S ASHLAND AVE 5650 S ASHLAND AVE 5650 S ASHLAND AVE 5650 S ASHLAND AVE 5629 S LOOMIS BLVD 1342 W 59TH ST 6145 A BRENDEEN ST 5900 S BISHOP ST 1325 W 59TH ST 5841 S ADA ST 5635 S ELIZABETH ST 6209 S ADA ST 5727 S ASHLAND AVE 5731 S ASHLAND AVE 6011 S ABERDEEN ST 6011 S ELIZABETH ST 6012 S MARSHFIELD AVE 5956 S ABERDEEN ST 5735 A SASHLAND AVE 5753 S ASHLAND AVE 5956 S ABERDEEN ST 5753 S ASHLAND AVE 5951 S W 63RD ST 1201 W 63RD ST | Owned by City | RS-3 RT-4 B1-1 B3-2 B3-2 B3-2 M1-1 M1-1 RS-3 C1-1 C1-1 M1-1 RS-3 RT-4 PD 1142 RS-3 RS-3 RS-3 RS-3 RS-3 RS-3 RS-3 RS-3 | 16 WEST ENGLEWOOD | Unverified | 11/10/1999 |
| 20-17-317-038-0000 20-17-320-047-0000 20-18-215-042-0000 20-18-215-042-0000 20-18-215-042-0000 20-18-215-042-0000 20-17-128-015-0000 20-17-128-015-0000 20-17-302-003-0000 20-17-302-003-0000 20-17-302-003-0000 20-17-302-003-0000 20-17-115-015-0000 20-17-116-013-0000 20-17-116-013-0000 20-17-315-001-0000 20-17-315-001-0000 20-17-315-001-0000 20-17-315-001-0000 20-17-315-001-0000 20-17-315-001-0000 20-17-315-001-0000 20-17-315-001-0000 20-17-315-001-0000 20-17-315-001-0000 20-17-315-001-0000 20-17-315-001-0000 20-17-315-001-0000 20-17-315-001-0000 20-17-315-001-0000 20-17-315-001-0000 20-17-315-0000 20-17-315-0000 20-17-315-0000 20-17-315-0000 | 1516 W 62ND ST 6156 S ADA ST 5758 S RACINE AVE 5616 S ASHLAND AVE 5650 S ASHLAND AVE 5650 S ASHLAND AVE 5829 S LOOMIS BLVD 1342 W 59TH ST 6154 S ABENDEEN ST 5900 S BISHOP ST 1325 W 59TH ST 5841 S ADA ST 5635 S ELIZABETH ST 6209 S ADA ST 5727 S ASHLAND AVE 5731 S ASHLAND AVE 5750 S SHERDEEN ST 5753 S ASHLAND AVE 5401 S WOLCOTT AVE 551 W 63RD ST 1201 W 63RD ST 1201 W 63RD ST 5750 S GREEN ST | Owned by City | RS-3 RT-4 B1-1 B3-2 B3-2 M1-1 M1-1 RS-3 C1-1 C1-1 M1-1 RS-3 RT-4 PD 1142 PD 1142 RS-3 RS-3 RS-3 RS-3 RS-3 RS-3 RS-3 RS-3 | 16 WEST ENGLEWOOD 16 NEW CITY 16 CHICAGO LAWN 16 WEST ENGLEWOOD 16 ENGLEWOOD 16 ENGLEWOOD 16 ENGLEWOOD 16 ENGLEWOOD 16 ENGLEWOOD | Unverified | 11/10/1999 - 7/9/1999 - |
| 20-17-317-038-0000 20-17-320-047-0000 20-18-215-042-0000 20-18-215-042-0000 20-18-215-042-0000 20-18-215-042-0000 20-17-128-015-0000 20-17-128-015-0000 20-17-1305-001-0000 20-17-302-003-0000 20-17-305-001-0000 20-17-115-015-0000 20-17-116-019-0000 20-17-116-019-0000 20-17-116-019-0000 20-17-116-019-0000 20-17-116-019-0000 20-17-116-019-0000 20-17-116-019-0000 20-17-116-019-0000 20-17-116-018-0000 20-17-116-018-0000 20-17-116-018-0000 20-17-116-018-0000 20-17-116-018-0000 20-17-116-018-0000 20-17-116-018-0000 20-17-116-018-0000 20-17-116-018-0000 20-17-116-018-0000 20-17-116-018-0000 20-17-116-018-0000 20-17-116-018-0000 20-17-116-018-0000 20-17-116-018-0000 20-17-116-018-0000 20-17-116-018-0000 20-17-116-018-0000 20-17-116-018-0000 20-17-116-018-0000 20-17-211-024-0000 20-18-316-026-0000 | 1516 W 62ND ST 6156 S ADA ST 5788 S RACINE AVE 5616 S ASHLAND AVE 5650 S ASHLAND AVE 5650 S ASHLAND AVE 5829 S LOOMIS BLVD 1342 W 59TH 5T 6154 S ABERDEEN ST 5900 S BISHOP ST 1325 W 59TH ST 5841 S ADA ST 5635 S ELIZABETH ST 6209 S ADA ST 5727 S ASHLAND AVE 5731 S W 59TH ST 6201 S MARSHFIELD AVE 5756 S ABERDEEN ST 5750 S GREEN ST | Owned by City | RS-3 RT-4 B1-1 B3-2 B3-2 M1-1 M1-1 RS-3 C1-1 M1-1 RS-3 RT-4 PD 1142 PD 1142 RS-3 RS-3 RS-3 RS-3 RS-3 RS-3 RS-3 RS-3 | 16 WEST ENGLEWOOD 16 ENGLEWOOD 16 ENGLEWOOD 16 WEST ENGLEWOOD 16 WEST ENGLEWOOD 16 WEST ENGLEWOOD 16 ENGLEWOOD | Unverified | 11/10/1999 |
| 20-17-317-038-0000 20-17-320-047-0000 20-18-215-042-0000 20-18-215-042-0000 20-18-215-042-0000 20-18-215-042-0000 20-17-128-015-0000 20-17-128-015-0000 20-17-302-003-0000 20-17-302-003-0000 20-17-302-003-0000 20-17-302-003-0000 20-17-115-015-0000 20-17-116-013-0000 20-17-116-013-0000 20-17-315-001-0000 20-17-315-001-0000 20-17-315-001-0000 20-17-315-001-0000 20-17-315-001-0000 20-17-315-001-0000 20-17-315-001-0000 20-17-315-001-0000 20-17-315-001-0000 20-17-315-001-0000 20-17-315-001-0000 20-17-315-001-0000 20-17-315-001-0000 20-17-315-001-0000 20-17-315-001-0000 20-17-315-001-0000 20-17-315-0000 20-17-315-0000 20-17-315-0000 20-17-315-0000 | 1516 W 62ND ST 6156 S ADA ST 5758 S RACINE AVE 5616 S ASHLAND AVE 5650 S ASHLAND AVE 5650 S ASHLAND AVE 5829 S LOOMIS BLVD 1342 W 59TH ST 6154 S ABENDEEN ST 5900 S BISHOP ST 1325 W 59TH ST 5841 S ADA ST 5635 S ELIZABETH ST 6209 S ADA ST 5727 S ASHLAND AVE 5731 S ASHLAND AVE 5750 S SHERDEEN ST 5753 S ASHLAND AVE 5401 S WOLCOTT AVE 551 W 63RD ST 1201 W 63RD ST 1201 W 63RD ST 5750 S GREEN ST | Owned by City | RS-3 RT-4 B1-1 B3-2 B3-2 M1-1 M1-1 RS-3 C1-1 C1-1 M1-1 RS-3 RT-4 PD 1142 PD 1142 RS-3 RS-3 RS-3 RS-3 RS-3 RS-3 RS-3 RS-3 | 16 WEST ENGLEWOOD 16 NEW CITY 16 CHICAGO LAWN 16 WEST ENGLEWOOD 16 ENGLEWOOD 16 ENGLEWOOD 16 ENGLEWOOD 16 ENGLEWOOD 16 ENGLEWOOD | Unverified | 11/10/1999 - 7/9/1999 - |
| 20-17-317-038-0000 20-17-320-047-0000 20-18-215-028-0000 20-18-215-040-0000 20-18-215-040-0000 20-18-215-040-0000 20-17-128-005-0000 20-17-128-005-0000 20-17-128-005-0000 20-17-305-001-0000 20-17-305-001-0000 20-17-305-001-0000 20-17-305-001-0000 20-17-310-0000 20-17-310-0000 20-17-310-0000 20-17-410-0000 20-17-410-0000 20-17-410-0000 20-17-410-0000 20-17-401-001-0000 20-17-401-001-0000 20-17-401-007-0000 20-17-201-0000 20-17-201-0000 20-17-201-0000 20-17-21-0000 20-17-21-0000 20-17-21-0000 20-17-21-00000 20-17-21-00000 20-17-21-00000 20-17-21-00000 20-17-21-00000 20-17-21-024-0000 20-19-316-026-0000 20-19-316-026-0000 20-19-316-026-0000 | 1516 W 62ND ST 6156 S ADA ST 6156 S ADA ST 5788 S RACINE AVE 5616 S ASHLAND AVE 5650 S ASHLAND AVE 5650 S ASHLAND AVE 5650 S ASHLAND AVE 5829 S LOOMIS BLVD 1342 W 59TH ST 6154 S ABRENEEN ST 5900 S BISHOP ST 1325 W 59TH ST 5841 S ADA ST 5635 S ELIZABETH ST 6209 S ADA ST 5727 S ASHLAND AVE 6011 S ABERDEEN ST 6011 S ELIZABETH ST 6011 S ELIZABETH ST 6011 S ELIZABETH ST 6011 S ELIZABETH ST 6011 S ABRIAND AVE 5731 S ASHLAND AVE 5731 S ASHLAND AVE 5731 S ASHLAND AVE 5956 S ABERDEEN ST 6201 S MARSHFIELD AVE 5956 S ABERDEEN ST 5753 S ASHLAND AVE 5401 S WOLCOTT AVE 2551 W 63RD ST 1201 W 63RD ST 1201 W 63RD ST 5750 S GREEN ST 5600 S MORGAN ST 2048 W 68TH PL 6723 S WINCHESTER AVE | Owned by City | RS-3 RT-4 B1-1 B3-2 B3-2 B3-2 M1-1 M1-1 RS-3 C1-1 C1-1 M1-1 RS-3 RT-4 PD 1142 RS-3 RS-3 RS-3 RS-3 RS-3 RS-3 RS-3 RS-3 | 16 WEST ENGLEWOOD 16 ENGLEWOOD 16 WEST ENGLEWOOD 16 WEST ENGLEWOOD 16 ENGLEWOOD 16 WEST ENGLEWOOD | Unverified | 11/10/1999 - 7/9/1999 - |
| 20-17-317-038-0000 20-17-320-047-0000 20-18-215-045-0000 20-18-215-042-0000 20-18-215-042-0000 20-18-215-042-0000 20-17-128-015-0000 20-17-128-015-0000 20-17-128-015-0000 20-17-302-003-0000 20-17-302-003-0000 20-17-302-003-0000 20-17-315-015-0000 20-17-315-001-0000 20-17-316-013-0000 20-17-316-013-0000 20-17-316-013-0000 20-17-316-013-0000 20-17-315-001-0000 20-17-315-001-0000 20-17-315-001-0000 20-17-315-001-0000 20-17-315-001-0000 20-17-315-001-0000 20-17-315-001-0000 20-17-315-001-0000 20-17-315-001-0000 20-17-315-001-0000 20-17-315-001-0000 20-17-315-001-0000 20-17-315-001-0000 20-17-315-001-0000 20-17-315-001-0000 20-17-315-001-0000 20-17-315-001-0000 20-17-315-001-0000 20-17-315-001-0000 | 1516 W 62ND ST 6156 S ADA ST 5758 S RACINE AVE 5616 S ASHLAND AVE 5650 S ASHLAND AVE 5650 S ASHLAND AVE 5829 S LOOMIS BLVD 1342 W 59TH ST 6154 S ABERDEEN ST 5900 S BISHOP ST 1325 W 59TH ST 6353 S ELIZABETH ST 6209 S ADA ST 5727 S ASHLAND AVE 5731 S ASHLAND AVE 5730 S SABROBEN ST 5750 S SABROBEN ST 5750 S GREEN ST 5753 S MORGAN ST 2048 W 68TH PL 6723 S WINCHESTER AVE 6716 S CARPENTER ST | Owned by City | RS-3 RT-4 B1-1 B3-2 B3-2 M1-1 M1-1 RS-3 C1-1 C1-1 M1-1 RS-3 RT-4 PD 1142 PD 1142 RS-3 RS-3 RS-3 RS-3 RS-3 RS-3 RS-3 RS-3 | 16 WEST ENGLEWOOD 16 ENGLEWOOD 16 NEW CITY 16 CHICAGO LAWN 16 WEST ENGLEWOOD 16 ENGLEWOOD 16 ENGLEWOOD 16 ENGLEWOOD 16 ENGLEWOOD 16 WEST ENGLEWOOD 16 ENGLEWOOD 16 WEST ENGLEWOOD | Unverified | 11/10/1999 - 7/9/1999 - |
| 20-17-317-038-0000 20-17-320-047-0000 20-18-215-042-0000 20-18-215-042-0000 20-18-215-042-0000 20-18-215-042-0000 20-17-128-015-0000 20-17-128-015-0000 20-17-128-015-0000 20-17-302-003-0000 20-17-302-003-0000 20-17-302-003-0000 20-17-315-015-0000 20-17-315-001-0000 20-17-316-009-0000 20-17-316-009-0000 20-17-316-009-0000 20-17-316-009-0000 20-17-316-009-0000 20-17-316-009-0000 20-17-316-009-0000 20-17-316-009-0000 20-17-316-009-0000 20-17-316-009-0000 20-17-316-009-0000 20-17-316-009-0000 20-17-316-009-0000 20-17-316-009-0000 20-17-316-018-0000 20-17-316-018-0000 20-17-316-018-0000 20-17-316-018-0000 20-17-316-018-0000 20-17-316-018-0000 20-17-316-018-0000 20-17-316-018-0000 20-17-316-018-0000 20-17-316-018-0000 20-17-316-026-0000 20-19-316-026-0000 20-19-316-026-0000 20-20-30-0000 20-20-30-0000 20-20-30-0000 20-20-30-0000 | 1516 W 62ND ST 6156 S ADA ST 5788 S RACINE AVE 5616 S ASHLAND AVE 5650 S ASHLAND AVE 5650 S ASHLAND AVE 5829 S LOOMIS BLVD 1342 W 59TH ST 6154 S ABERDEEN ST 5900 S BISHOP ST 1325 W 59TH ST 5841 S ADB ST 5635 S ELIZABETH ST 6209 S ADA ST 5727 S ASHLAND AVE 5731 S ASHLAND AVE 5730 S ABERDEEN ST 5750 S ABERDEEN ST 5750 S GREEN ST | Owned by City | RS-3 RT-4 B1-1 B3-2 B3-2 M1-1 M1-1 RS-3 C1-1 M1-1 RS-3 RT-4 PD 1142 PD 1142 RS-3 RS-3 RS-3 RS-3 RS-3 RS-3 RS-3 RS-3 | 16 WEST ENGLEWOOD 16 ENGLEWOOD 16 ENGLEWOOD 16 ENGLEWOOD 16 ENGLEWOOD 16 ENGLEWOOD 16 WEST ENGLEWOOD 16 WEST ENGLEWOOD 16 ENGLEWOOD 16 WEST ENGLEWOOD 16 WEST ENGLEWOOD 16 WEST ENGLEWOOD 16 ENGLEWOOD 16 ENGLEWOOD 16 ENGLEWOOD 16 ENGLEWOOD 16 ENGLEWOOD 16 WEST ENGLEWOOD 16 ENGLEWOOD 16 ENGLEWOOD 16 WEST ENGLEWOOD 16 WEST ENGLEWOOD | Unverified | 11/10/1999 - 7/9/1999 - |
| 20-17-317-038-0000 20-17-320-047-0000 20-18-215-042-0000 20-18-215-042-0000 20-18-215-042-0000 20-18-215-042-0000 20-17-128-005-0000 20-17-128-005-0000 20-17-128-005-0000 20-17-302-003-0000 20-17-302-003-0000 20-17-302-003-0000 20-17-315-001-0000 20-17-315-001-0000 20-17-316-009-0000 20-17-316-009-0000 20-17-316-009-0000 20-17-316-009-0000 20-17-316-009-0000 20-17-316-009-0000 20-17-316-009-0000 20-17-316-009-0000 20-17-316-009-0000 20-17-316-009-0000 20-17-316-009-0000 20-17-316-009-0000 20-17-316-009-0000 20-17-316-0000 20-17-316-0000 20-17-316-0000 20-17-316-0000 20-17-316-0000 20-17-316-0000 20-17-316-0000 20-17-316-0000 20-17-316-0000 20-17-316-0000 20-17-316-0000 20-17-316-0000 20-17-316-0000 20-17-316-0000 20-20-30000 20-20-30000 20-20-30000 20-20-30000 20-20-30000 20-20-30000 | 1516 W 62ND ST 6156 S ADA ST 5788 S RACINE AVE 5616 S ASHLAND AVE 5650 S ASHLAND AVE 5650 S ASHLAND AVE 5829 S LOOMIS BLVD 1342 W 59TH 5T 6154 S ABERDEEN ST 5900 S BISHOP ST 1325 W 59TH ST 5841 S ADB ST 5635 S ELIZABETH ST 6209 S ADA ST 5727 S ASHLAND AVE 5731 S ASHLAND AVE 5730 S GREEN ST 5750 S GREEN ST | Owned by City | RS-3 RT-4 B1-1 B3-2 B3-2 M1-1 M1-1 RS-3 C1-1 M1-1 RS-3 RT-4 PD 1142 PD 1142 RS-3 RS-3 RS-3 RS-3 RS-3 RS-3 RS-3 RS-3 | 16 WEST ENGLEWOOD 16 ENGLEWOOD 16 ENGLEWOOD 16 ENGLEWOOD 16 WEST ENGLEWOOD 16 ENGLEWOOD 16 ENGLEWOOD 16 WEST ENGLEWOOD | Unverified | 11/10/1999 - 7/9/1999 - |
| 20-17-317-038-0000 20-17-320-047-0000 20-18-215-045-0000 20-18-215-042-0000 20-18-215-042-0000 20-18-215-042-0000 20-17-128-005-0000 20-17-128-005-0000 20-17-318-005-0000 20-17-318-005-0000 20-17-319-001-0000 20-17-319-001-0000 20-17-315-001-0000 20-17-315-001-0000 20-17-315-001-0000 20-17-315-001-0000 20-17-315-001-0000 20-17-315-001-0000 20-17-315-001-0000 20-17-315-001-0000 20-17-315-001-0000 20-17-315-001-0000 20-17-315-001-0000 20-17-315-001-0000 20-17-315-001-0000 20-17-315-001-0000 20-17-315-001-0000 20-20-315-0000 20-20-315-0000 20-20-315-0000 20-20-315-0000 20-20-310-0000 20-20-310-0000 20-20-310-0000 20-20-310-0000 20-20-310-0000 20-20-310-0000 20-20-310-0000 20-20-310-0000 20-20-310-0000 20-20-310-0000 20-20-310-0000 20-20-310-0000 20-20-310-0000 20-20-310-0000 20-20-310-0000 20-20-310-0000 20-20-310-0000 20-20-310-0000 20-20-310-0000 20-20-310-0000 | 1516 W 62ND ST 6156 S ADA ST 5758 S RACINE AVE 5616 S ASHLAND AVE 5650 S ASHLAND AVE 5650 S ASHLAND AVE 5829 S LOOMIS BLVD 1342 W 59TH ST 6154 S ABERDEEN ST 5900 S BISHOP ST 1325 W 59TH ST 5841 S ADA ST 5737 S ASHLAND AVE 5731 S ASHLAND AVE 6731 S ASHLAND AVE 6731 S ASHLAND AVE 5731 S ASHLAND AVE 5731 S ASHLAND AVE 6011 S LUZABETH ST 6201 S MARSHFIELD AVE 5956 S ABERDEEN ST 5753 S ASHLAND AVE 5751 S ASHLAND AVE 5751 S ASHLAND AVE 6716 S CARENTER ST 6201 S MARSHFIELD AVE 5756 S ABERDEEN ST 5753 S ASHLAND AVE 5751 S ASHLAND ST 5753 S ASHLAND ST 5750 S GREEN ST | Owned by City | RS-3 RT-4 B1-1 B3-2 B3-2 M1-1 M1-1 RS-3 C1-1 C1-1 C1-1 RS-3 RT-4 PD 1142 PD 1142 PD 1142 RS-3 RS-3 RS-3 RS-3 RS-3 RS-3 RS-3 RS-3 | 16 WEST ENGLEWOOD 16 ENGLEWOOD 16 NEW CITY 16 CHICAGO LAWN 16 WEST ENGLEWOOD 16 ENGLEWOOD 16 ENGLEWOOD 16 ENGLEWOOD 16 WEST ENGLEWOOD 16 ENGLEWOOD 16 ENGLEWOOD 16 ENGLEWOOD | Unverified | 11/10/1999 - 7/9/1999 - |
| 20-17-317-038-0000 20-17-320-047-0000 20-18-215-045-0000 20-18-215-042-0000 20-18-215-042-0000 20-18-215-042-0000 20-17-128-005-0000 20-17-128-005-0000 20-17-138-0000 20-17-305-001-0000 20-17-305-001-0000 20-17-115-015-0000 20-17-115-015-0000 20-17-116-013-0000 20-17-116-013-0000 20-17-116-013-0000 20-17-116-013-0000 20-17-116-013-0000 20-17-116-013-0000 20-17-116-013-0000 20-17-116-013-0000 20-17-116-013-0000 20-17-116-013-0000 20-17-116-013-0000 20-17-116-013-0000 20-17-116-013-0000 20-17-116-013-0000 20-17-116-013-0000 20-17-116-013-0000 20-17-116-013-0000 20-20-107-007-0000 20-17-110-024-0000 20-17-110-024-0000 20-17-110-024-0000 20-17-110-024-0000 20-17-110-024-0000 20-17-110-024-0000 20-17-110-010-0000 20-20-107-007-0000 20-20-107-007-0000 20-20-107-007-0000 20-20-107-007-0000 20-20-107-018-0000 20-20-107-018-0000 20-20-107-018-0000 20-20-107-0000 20-20-107-0000 20-20-108-0000 20-20-108-0000 20-20-108-0000 | 1516 W 62ND ST 6156 S ADA ST 5788 S RACINE AVE 5616 S ASHLAND AVE 5650 S ASHLAND AVE 5650 S ASHLAND AVE 5829 S LOOMIS BLVD 1342 W 59TH ST 6154 S ABERDEEN ST 5900 S BISHOP ST 1325 W 59TH ST 5841 S ADA ST 5727 S ASHLAND AVE 5731 S ASHLAND AVE 5750 S GREEN ST | Owned by City | RS-3 RT-4 B1-1 B3-2 B3-2 M1-1 M1-1 RS-3 C1-1 C1-1 RS-3 RT-4 PD 1142 PD 1142 RS-3 RS-3 RS-3 RS-3 RS-3 RS-3 RS-3 RS-3 | 16 WEST ENGLEWOOD 16 ENGLEWOOD 16 ENGLEWOOD 16 WEST ENGLEWOOD 16 ENGLEWOOD | Unverified | 11/10/1999 - 7/9/1999 - |
| 20-17-317-038-0000 20-17-320-047-0000 20-18-215-042-0000 20-18-215-042-0000 20-18-215-042-0000 20-18-215-042-0000 20-17-128-005-0000 20-17-128-005-0000 20-17-138-005-0000 20-17-302-003-0000 20-17-302-003-0000 20-17-302-003-0000 20-17-315-001-0000 20-17-315-001-0000 20-17-316-009-0000 20-17-316-009-0000 20-17-316-009-0000 20-17-316-009-0000 20-17-316-009-0000 20-17-316-009-0000 20-17-316-009-0000 20-17-316-009-0000 20-17-316-009-0000 20-17-316-009-0000 20-17-316-009-0000 20-17-316-009-0000 20-17-316-009-0000 20-17-316-009-0000 20-17-316-0000 20-17-316-0000 20-17-316-0000 20-17-316-0000 20-17-316-0000 20-17-316-0000 20-17-316-0000 20-17-316-0000 20-17-316-0000 20-17-316-0000 20-17-316-0000 20-17-316-0000 20-19-316-026-0000 20-19-316-026-0000 20-20-407-001-0000 20-20-409-010-0000 20-20-409-010-0000 20-20-410-040-0000 20-20-410-040-0000 | 1516 W 62ND ST 6156 S ADA ST 5788 S RACINE AVE 5616 S ASHLAND AVE 5650 S ASHLAND AVE 5650 S ASHLAND AVE 5829 S LOOMIS BLVD 1342 W 59TH ST 6154 S ABREDEEN ST 5900 S BISHOP ST 1325 W 59TH ST 5841 S ADA ST 5635 S ELIZABETH ST 6209 S ADA ST 5727 S ASHLAND AVE 5731 S ASHLAND AVE 5730 S GREEN ST 5750 S GREEN ST | Owned by City | RS-3 RT-4 B1-1 B3-2 B3-2 M1-1 M1-1 RS-3 C1-1 C1-1 C1-1 RS-3 RT-4 PD 1142 PD 1142 RS-3 RS-3 RS-3 RS-3 RS-3 C2-2 RS-3 B1-1 C1-2 RS-3 RS-3 RS-3 RS-3 RS-3 RS-3 RS-3 RS-3 | 16 WEST ENGLEWOOD 16 ENGLEWOOD 16 ENGLEWOOD 16 ENGLEWOOD 16 WEST ENGLEWOOD 16 ENGLEWOOD 16 ENGLEWOOD 16 WEST ENGLEWOOD 16 ENGLEWOOD 16 ENGLEWOOD 16 ENGLEWOOD 16 WEST ENGLEWOOD 16 WEST ENGLEWOOD 16 WEST ENGLEWOOD 16 WEST ENGLEWOOD | Unverified | 11/10/1999 - 7/9/1999 - |
| 20-17-317-038-0000 20-17-320-047-0000 20-18-215-045-0000 20-18-215-042-0000 20-18-215-042-0000 20-18-215-042-0000 20-17-128-005-0000 20-17-128-015-0000 20-17-138-005-0000 20-17-315-0000 20-17-315-0000 20-17-315-0000 20-17-315-0000 20-17-315-0000 20-17-315-0000 20-17-315-0000 20-17-315-0000 20-17-315-0000 20-17-315-0000 20-17-315-0000 20-17-315-0000 20-17-315-0000 20-17-315-0000 20-17-315-0000 20-17-315-0000 20-17-315-0000 20-17-315-0000 20-17-315-0000 20-17-315-0000 20-17-315-0000 20-17-315-0000 20-17-315-0000 20-17-315-0000 20-17-315-0000 20-17-315-0000 20-17-315-0000 20-17-315-0000 20-17-315-0000 20-17-315-0000 20-17-315-0000 20-17-315-0000 20-17-315-0000 20-17-315-0000 20-17-315-0000 20-17-315-0000 20-17-315-0000 20-17-315-0000 20-20-310-0000 20-20-310-0000 20-20-310-0000 20-20-310-0000 20-20-310-0000 20-20-310-0000 20-20-310-0000 20-20-310-0000 20-20-310-0000 20-20-310-0000 20-20-310-0000 20-20-310-0000 20-20-310-0000 20-20-310-0000 20-20-310-0000 20-20-310-0000 20-20-310-0000 20-20-310-0000 20-20-310-0000 20-20-310-0000 20-20-310-0000 20-20-310-0000 20-20-310-0000 20-20-310-0000 20-20-310-0000 20-20-310-0000 20-20-310-0000 20-20-310-0000 20-20-310-0000 20-20-310-0000 20-20-310-0000 20-20-310-0000 20-20-310-0000 20-20-310-0000 20-20-310-0000 20-20-310-0000 20-20-310-0000 20-20-310-0000 20-20-310-0000 20-20-310-0000 20-20-310-0000 20-20-310-0000 20-20-310-0000 20-20-310-0000 20-20-310-0000 20-20-310-0000 20-20-310-0000 20-20-310-0000 20-20-310-0000 20-20-310-0000 20-20-310-0000 | 1516 W 62ND ST 6156 S ADA ST 5758 S RACINE AVE 5616 S ASHLAND AVE 5650 S ASHLAND AVE 5650 S ASHLAND AVE 5829 S LOOMIS BLVD 1342 W 59TH ST 6154 S ABERDEEN ST 5900 S BISHOP ST 1325 W 59TH ST 5841 S ADA ST 5737 S ASHLAND AVE 5731 S ASHLAND AVE 6731 S ASHLAND AVE 6731 S ASHLAND AVE 5731 S ASHLAND AVE 5731 S ASHLAND AVE 6011 S LUZABETH ST 6201 S ADA ST 5727 S ASHLAND AVE 5731 S ASHLAND AVE 5731 S ASHLAND AVE 5731 S ASHLAND AVE 5731 S ASHLAND AVE 5733 S ASHLAND AVE 5750 S GREEN ST 5753 S ASHLAND AVE 5751 S WORDEEN ST 5750 S GREEN ST | Owned by City | RS-3 RT-4 B1-1 B3-2 B3-2 M1-1 M1-1 RS-3 C1-1 C1-1 C1-1 RS-3 RT-4 PD 1142 PD 1142 PD 1142 RS-3 RS-3 RS-3 RS-3 RS-3 RS-3 RS-3 C1-2 RS-3 RS-3 RS-3 RS-3 RS-3 RS-3 RS-3 RS-3 | 16 WEST ENGLEWOOD 16 ENGLEWOOD 16 NEW CITY 16 CHICAGO LAWN 16 WEST ENGLEWOOD 16 ENGLEWOOD 16 ENGLEWOOD 16 ENGLEWOOD 16 WEST ENGLEWOOD 16 ENGLEWOOD 16 WEST ENGLEWOOD | Unverified | 11/10/1999 - 7/9/1999 - |
| 20-17-317-038-0000 20-17-320-047-0000 20-18-215-045-0000 20-18-215-042-0000 20-18-215-042-0000 20-18-215-042-0000 20-17-128-005-0000 20-17-128-005-0000 20-17-138-0000 20-17-305-001-0000 20-17-305-001-0000 20-17-115-015-0000 20-17-115-015-0000 20-17-116-015-0000 20-17-116-015-0000 20-17-116-015-0000 20-17-116-015-0000 20-17-116-015-0000 20-17-116-015-0000 20-17-116-015-0000 20-17-116-015-0000 20-17-116-015-0000 20-17-116-015-0000 20-17-116-015-0000 20-17-116-015-0000 20-17-116-015-0000 20-17-116-015-0000 20-17-116-015-0000 20-17-116-015-0000 20-17-116-015-0000 20-17-116-015-0000 20-17-116-015-0000 20-17-116-015-0000 20-20-107-007-0000 20-20-107-007-0000 20-20-107-007-0000 20-20-107-007-0000 20-20-107-007-0000 20-20-107-007-0000 20-20-107-007-0000 20-20-107-005-0000 20-20-107-005-0000 20-20-107-005-0000 20-20-116-0000 20-20-116-0000 20-20-116-0000 20-20-116-0000 20-20-116-0000 20-20-116-0000 20-20-116-0000 20-20-116-0000 20-20-116-0000 20-20-116-0000 20-20-116-0000 20-20-20-116-0000 | 1516 W 62ND ST 6156 S ADA ST 5788 S RACINE AVE 5616 S ASHLAND AVE 5650 S ASHLAND AVE 5650 S ASHLAND AVE 5829 S LOOMIS BLVD 1342 W 59TH ST 6154 S ABERDEEN ST 5900 S BISHOP ST 1325 W 59TH ST 5635 S ELIZABETH ST 6209 S ADA ST 5727 S ASHLAND AVE 5731 S ASHLAND ST 6001 S MERDEEN ST 5750 S GREEN ST | Owned by City | RS-3 RT-4 B1-1 B3-2 B3-2 M1-1 M1-1 RS-3 C1-1 C1-1 RS-3 RT-4 PD 1142 PD 1142 PD 1142 RS-3 RS-3 RS-3 RS-3 RS-3 RS-3 RS-3 RS-3 | 16 WEST ENGLEWOOD 16 ENGLEWOOD 16 ENGLEWOOD 16 ENGLEWOOD 16 WEST ENGLEWOOD 16 ENGLEWOOD 16 WEST ENGLEWOOD 16 WEST ENGLEWOOD 16 ENGLEWOOD 16 WEST ENGLEWOOD | Unverified | 11/10/1999 - 7/9/1999 - |
| 20-17-317-038-0000 20-17-320-047-0000 20-18-215-042-0000 20-18-215-042-0000 20-18-215-042-0000 20-18-215-042-0000 20-17-128-005-0000 20-17-128-005-0000 20-17-128-005-0000 20-17-302-003-0000 20-17-302-003-0000 20-17-302-003-0000 20-17-315-001-0000 20-17-315-001-0000 20-17-315-001-0000 20-17-316-009-0000 20-17-316-009-0000 20-17-316-009-0000 20-17-316-009-0000 20-17-316-009-0000 20-17-316-009-0000 20-17-316-009-0000 20-17-316-009-0000 20-17-316-009-0000 20-17-316-009-0000 20-17-316-009-0000 20-17-316-009-0000 20-17-316-009-0000 20-17-316-009-0000 20-17-316-009-0000 20-17-316-009-0000 20-17-316-009-0000 20-17-316-009-0000 20-17-316-009-0000 20-20-309-010-0000 20-20-309-010-0000 20-20-410-0000 20-20-20-309-010-0000 20-20-20-309-010-0000 20-20-20-309-0000 20-20-313-016-0000 20-20-20-37-0000 20-20-20-37-0000 20-20-20-37-0000 | 1516 W 62ND ST 6156 S ADA ST 5788 S RACINE AVE 5616 S ASHLAND AVE 5650 S ASHLAND AVE 5650 S ASHLAND AVE 5829 S LOOMIS BLVD 1342 W 59TH ST 6154 S ABREDEEN ST 5900 S BISHOP ST 1325 W 59TH ST 5841 S ADA ST 5635 S ELIZABETH ST 6209 S ADA ST 5727 S ASHLAND AVE 5731 S ASHLAND AVE 5730 S GREEN ST 5750 S GREEN ST | Owned by City | RS-3 RT-4 B1-1 B3-2 B3-2 M1-1 M1-1 RS-3 C1-1 C1-1 C1-1 RS-3 RT-4 PD 1142 PD 1142 RS-3 RS-3 RS-3 RS-3 RS-3 C2-2 RS-3 RS-3 RS-3 RS-3 RS-3 RS-3 RS-3 RS-3 | 16 WEST ENGLEWOOD 16 ENGLEWOOD 16 ENGLEWOOD 16 ENGLEWOOD 16 WEST ENGLEWOOD 16 ENGLEWOOD 16 ENGLEWOOD 16 WEST ENGLEWOOD 16 ENGLEWOOD 16 ENGLEWOOD 16 WEST ENGLEWOOD | Unverified | 11/10/1999 - 7/9/1999 - |
| 20-17-317-038-0000 20-17-320-047-0000 20-18-215-042-0000 20-18-215-042-0000 20-18-215-042-0000 20-18-215-042-0000 20-17-128-005-0000 20-17-128-015-0000 20-17-128-015-0000 20-17-302-003-0000 20-17-302-003-0000 20-17-302-003-0000 20-17-315-015-0000 20-17-315-015-0000 20-17-315-015-0000 20-17-315-010-0000 20-17-315-010-0000 20-17-315-001-0000 20-17-315-001-0000 20-17-315-001-0000 20-17-315-001-0000 20-17-315-001-0000 20-17-315-001-0000 20-17-315-001-0000 20-17-315-001-0000 20-17-315-001-0000 20-17-315-001-0000 20-17-315-001-0000 20-17-315-001-0000 20-20-107-007-0000 20-107-007-0000 20-107-007-0000 20-107-007-0000 20-107-007-0000 20-107-007-0000 20-107-007-0000 20-107-007-0000 20-107-007-0000 20-20-107-007-0000 20-20-107-007-0000 20-20-107-007-0000 20-20-107-018-0000 20-20-107-018-0000 20-20-108-008-0000 20-20-118-016-0000 20-20-218-018-0000 20-20-218-018-0000 20-20-218-018-0000 20-20-218-018-0000 20-20-218-018-0000 20-20-218-018-0000 20-20-218-018-0000 20-20-218-018-0000 20-20-218-018-0000 20-20-118-017-0000 20-20-118-017-0000 20-20-118-017-0000 20-20-31-0000 20-20-31-0000 | 1516 W 62ND ST 6156 S ADA ST 5788 S RACINE AVE 5616 S ASHLAND AVE 5650 S ASHLAND AVE 5650 S ASHLAND AVE 5829 S LOOMIS BLVD 1342 W 59TH ST 6154 S ABERDEEN ST 5900 S BISHOP ST 1325 W 59TH ST 5841 S ADA ST 5735 S ELIZABETH ST 6209 S ADA ST 5727 S ASHLAND AVE 5731 S ASHLAND AVE 5736 S ABERDEEN ST 5750 S GREEN ST 5750 S GREEN ST 5760 S MORGAN ST 2048 W 68TH PL 6723 S WINCHESTER AVE 6716 S CARPENTER ST 6833 S JUSTINE ST 1223 W 63RD ST 6338 S RACINE AVE 6559 S MAY ST 6423 S ASHLAND AVE 1038 W 69TH ST 6424 S ASHLAND AVE 1038 W 69TH ST | Owned by City | RS-3 RT-4 B1-1 B3-2 B3-2 M1-1 M1-1 RS-3 C1-1 C1-1 RS-3 RT-4 PD 1142 PD 1142 PD 1142 RS-3 RS-3 RS-3 RS-3 RS-3 RS-3 RS-3 RS-3 | 16 WEST ENGLEWOOD 16 WEST ENGLEWOOD 16 WEST ENGLEWOOD | Unverified | 11/10/1999 - 7/9/1999 - |
| 20-17-317-038-0000 20-17-320-047-0000 20-18-215-042-0000 20-18-215-042-0000 20-18-215-042-0000 20-18-215-042-0000 20-17-128-005-0000 20-17-128-005-0000 20-17-128-005-0000 20-17-302-003-0000 20-17-302-003-0000 20-17-302-003-0000 20-17-315-001-0000 20-17-315-001-0000 20-17-315-001-0000 20-17-316-009-0000 20-17-316-009-0000 20-17-316-009-0000 20-17-316-009-0000 20-17-316-009-0000 20-17-316-009-0000 20-17-316-009-0000 20-17-316-009-0000 20-17-316-009-0000 20-17-316-009-0000 20-17-316-009-0000 20-17-316-009-0000 20-17-316-009-0000 20-17-316-009-0000 20-17-316-009-0000 20-17-316-009-0000 20-17-316-009-0000 20-17-316-009-0000 20-17-316-009-0000 20-20-309-010-0000 20-20-309-010-0000 20-20-410-0000 20-20-20-309-010-0000 20-20-20-309-010-0000 20-20-20-309-0000 20-20-313-016-0000 20-20-20-37-0000 20-20-20-37-0000 20-20-20-37-0000 | 1516 W 62ND ST 6156 S ADA ST 5788 S RACINE AVE 5616 S ASHLAND AVE 5650 S ASHLAND AVE 5650 S ASHLAND AVE 5829 S LOOMIS BLVD 1342 W 59TH ST 6154 S ABREDEEN ST 5900 S BISHOP ST 1325 W 59TH ST 5841 S ADA ST 5635 S ELIZABETH ST 6209 S ADA ST 5727 S ASHLAND AVE 5731 S ASHLAND AVE 5730 S GREEN ST 5750 S GREEN ST | Owned by City | RS-3 RT-4 B1-1 B3-2 B3-2 M1-1 M1-1 RS-3 C1-1 C1-1 C1-1 RS-3 RT-4 PD 1142 PD 1142 PD 1142 RS-3 RS-3 RS-3 RS-3 RS-3 RS-3 RS-3 RS-3 | 16 WEST ENGLEWOOD 16 ENGLEWOOD 16 ENGLEWOOD 16 ENGLEWOOD 16 WEST ENGLEWOOD 16 ENGLEWOOD 16 ENGLEWOOD 16 WEST ENGLEWOOD 16 ENGLEWOOD 16 ENGLEWOOD 16 WEST ENGLEWOOD | Unverified | 11/10/1999 - 7/9/1999 - |
| 20-17-317-038-0000 20-17-320-047-0000 20-18-215-045-0000 20-18-215-042-0000 20-18-215-042-0000 20-18-215-042-0000 20-17-128-005-0000 20-17-128-005-0000 20-17-138-005-0000 20-17-303-0000 20-17-303-0000 20-17-303-0000 20-17-303-0000 20-17-315-001 20-17-315-001 20-17-315-001 20-17-315-001 20-17-315-001 20-17-315-001 20-17-315-001 20-17-315-001 20-17-315-001 20-17-315-001 20-17-315-001 20-17-315-001 20-17-315-001 20-17-315-001 20-17-315-001 20-17-315-001 20-17-315-001 20-17-315-001 20-17-315-001 20-17-315-001 20-17-315-001 20-17-315-001 20-17-315-001 20-17-315-001 20-17-315-001 20-17-315-001 20-17-315-001 20-17-315-001 20-17-315-001 20-17-315-001 20-17-315-001 20-17-315-001 20-17-315-001 20-17-315-001 20-17-315-001 20-17-315-001 20-17-315-001 20-17-315-001 20-17-315-001 20-20-17-002 20-17-002 20-17-002 20-20-17-002 20-20-309-0114-0000 20-20-309-0114-0000 20-20-310-0000 20-20-310-0000 20-20-310-0000 20-20-310-0000 20-20-310-0000 20-20-310-0000 20-20-310-0000 20-20-310-0000 20-20-310-0000 20-20-310-0000 20-20-310-0000 20-20-310-0000 20-20-310-0000 20-20-310-0000 20-20-310-0000 20-20-310-0000 20-20-310-0000 20-20-310-0000 20-20-310-0000 20-20-310-0000 20-20-310-0000 20-20-310-0000 20-20-310-0000 20-20-310-0000 20-20-310-0000 20-20-310-0000 20-20-310-0000 20-20-310-0000 20-20-310-0000 20-20-310-0000 20-20-310-0000 20-20-310-0000 20-20-310-0000 20-20-310-0000 20-20-310-0000 20-20-310-0000 20-20-310-0000 20-20-310-0000 20-20-310-0000 20-20-310-0000 20-20-310-0000 20-20-310-0000 20-20-310-0000 20-20-310-0000 20-20-310-0000 20-20-310-0000 20-20-310-0000 20-20-310-0000 20-20-310-0000 20-20-310-0000 20-20-310-0000 20-20-310-0000 20-20-310-0000 20-20-310-0000 20-20-310-0000 20-20-310-0000 20-20-310-0000 20-20-310-0000 20-20-310-0000 20-20-310-0000 20-20-310-0000 20-20-310-0000 20-20-310-0000 20-20-310-0000 20-20-310-0000 20-20-310-0000 20-20-310-0000 20-20-310-0000 20-20-310-0000 20-20-310-0000 20-20-310-0000 20-20-310-0000 20-310-310000 20-310-310000000000000000000000000000000 | 1516 W 62ND ST 6156 S ADA ST 5788 S RACINE AVE 5616 S ASHLAND AVE 5650 S ASHLAND AVE 5650 S ASHLAND AVE 5829 S LOOMIS BLVD 1342 W 59TH ST 6154 S ABERDEEN ST 5900 S BISHOP ST 1325 W 59TH ST 5841 S ADA ST 5737 S ASHLAND AVE 5731 S ASHLAND AVE 5750 S GREEN ST 575 | Owned by City | RS-3 RT-4 B1-1 B3-2 B3-2 M1-1 M1-1 RS-3 C1-1 C1-1 C1-1 RS-3 RT-4 PD 1142 PD 1142 PD 1142 RS-3 RS-3 RS-3 RS-3 RS-3 RS-3 RS-3 RS-3 | 16 WEST ENGLEWOOD 16 ENGLEWOOD 16 WEST ENGLEWOOD 16 ENGLEWOOD 16 ENGLEWOOD 16 WEST ENGLEWOOD | Unverified | 11/10/1999 - 7/9/1999 - |
| 20-17-317-038-0000 20-17-320-047-0000 20-18-215-042-0000 20-18-215-042-0000 20-18-215-042-0000 20-18-215-042-0000 20-17-128-005-0000 20-17-128-005-0000 20-17-128-005-0000 20-17-302-003-0000 20-17-302-003-0000 20-17-302-003-0000 20-17-302-003-0000 20-17-115-015-0000 20-17-115-015-0000 20-17-116-009-0000 20-17-116-009-0000 20-17-116-009-0000 20-17-116-009-0000 20-17-116-009-0000 20-17-116-009-0000 20-17-116-009-0000 20-17-116-009-0000 20-17-116-009-0000 20-17-116-009-0000 20-17-116-009-0000 20-17-116-009-0000 20-17-116-009-0000 20-17-116-009-0000 20-17-116-009-0000 20-17-116-009-0000 20-17-116-009-0000 20-17-116-009-0000 20-17-116-009-0000 20-17-116-009-0000 20-17-116-009-0000 20-19-10-009-0000 20-19-10-009-0000 20-20-107-0018-0000 20-20-117-018-0000 20-20-118-016-0000 20-20-118-016-0000 20-20-118-016-0000 20-20-118-016-0000 20-20-118-016-0000 20-20-118-016-0000 20-20-118-016-0000 20-20-118-016-0000 20-20-118-016-0000 20-20-118-016-0000 20-20-118-016-0000 20-20-118-016-0000 20-20-118-016-0000 20-20-118-016-0000 20-20-118-016-0000 20-20-118-016-0000 20-20-118-016-0000 20-20-118-016-0000 20-20-118-016-0000 20-20-118-016-0000 20-20-118-016-0000 20-20-118-016-0000 20-20-118-016-0000 20-20-118-016-0000 | 1516 W 62ND ST 6156 S ADA ST 5788 S RACINE AVE 5616 S ASHLAND AVE 5650 S ASHLAND AVE 5650 S ASHLAND AVE 5829 S LOOMIS BLVD 1342 W 59TH ST 6154 S ABRENDEN ST 5900 S BISHOP ST 1325 W 59TH ST 5635 S ELIZABETH ST 6209 S ADA ST 5727 S ASHLAND AVE 5731 S ASHLAND AVE 5730 S GREEN ST 5750 | Owned by City | RS-3 RT-4 B1-1 B3-2 B3-2 M1-1 M1-1 RS-3 C1-1 C1-1 C1-1 RS-3 RT-4 PD 1142 PD 1142 RS-3 RS-3 RS-3 RS-3 RS-3 C2-2 RS-3 RS-3 RS-3 RS-3 RS-3 RS-3 RS-3 RS-3 | 16 WEST ENGLEWOOD 16 ENGLEWOOD 16 ENGLEWOOD 16 ENGLEWOOD 16 WEST ENGLEWOOD 16 ENGLEWOOD 16 ENGLEWOOD 16 ENGLEWOOD 16 WEST ENGLEWOOD 16 ENGLEWOOD 16 ENGLEWOOD 16 ENGLEWOOD 16 ENGLEWOOD 16 WEST ENGLEWOOD | Unverified | 11/10/1999 - 7/9/1999 - |
| 20-17-317-038-0000 20-17-327-047-0000 20-18-215-045-0000 20-18-215-042-0000 20-18-215-042-0000 20-18-215-042-0000 20-17-128-005-0000 20-17-128-005-0000 20-17-128-005-0000 20-17-302-003-0000 20-17-302-003-0000 20-17-302-003-0000 20-17-315-001-0000 20-17-315-001-0000 20-17-315-001-0000 20-17-315-001-0000 20-17-315-001-0000 20-17-315-001-0000 20-17-315-001-0000 20-17-315-001-0000 20-17-315-001-0000 20-17-315-001-0000 20-17-315-001-0000 20-17-315-001-0000 20-17-315-001-0000 20-17-315-001-0000 20-17-315-001-0000 20-17-315-001-0000 20-17-315-001-0000 20-17-315-001-0000 20-20-31-0000 20-17-315-001-0000 20-17-315-001-0000 20-17-315-005-0000 20-17-315-005-0000 20-17-315-005-0000 20-17-315-005-0000 20-20-310-0000 20-20-310-0000 20-20-310-0000 20-20-310-0000 20-20-310-0000 20-20-310-0000 20-20-310-0000 20-20-310-0000 20-20-310-0000 20-20-310-0000 20-20-310-0000 20-20-310-0000 20-20-310-0000 20-20-310-0000 20-20-310-0000 20-20-310-0000 20-20-310-0000 20-20-310-0000 20-20-310-0000 20-20-310-0000 20-20-310-0000 20-20-310-0000 20-20-310-0000 20-20-310-0000 20-20-310-0000 20-20-310-0000 20-20-310-0000 20-20-310-0000 20-20-310-0000 20-20-310-0000 20-20-310-0000 20-20-310-0000 20-20-310-0000 20-20-310-0000 20-20-310-0000 20-20-310-0000 20-20-310-0000 20-20-310-0000 20-20-310-0000 20-20-310-0000 20-20-310-0000 20-20-310-0000 20-20-310-0000 20-20-310-0000 20-20-310-0000 20-20-310-0000 20-20-310-0000 20-20-310-0000 20-20-310-0000 20-20-310-0000 20-20-310-0000 20-20-310-0000 20-20-310-0000 20-20-310-0000 20-20-310-0000 20-20-310-0000 20-20-310-0000 20-20-310-0000 20-20-310-0000 20-20-310-0000 20-20-310-0000 20-20-310-0000 20-20-310-0000 20-20-310-0000 20-20-310-0000 20-20-310-0000 20-20-310-0000 20-20-310-0000 20-20-310-0000 20-20-310-0000 20-20-310-0000 20-20-310-0000 20-20-310-0000 20-20-310-0000 20-20-310-0000 20-20-310-0000 20-20-310-0000 20-20-310-0000 20-20-310-0000 20-20-310-0000 20-20-310-0000 20-20-310-0000 20-20-310-0000 20-20-310-0000 20-310-00000000 20-310-000000000000000000000000000000000 | 1516 W 62ND ST 6156 S ADA ST 5788 S RACINE AVE 5616 S ASHLAND AVE 5650 S ASHLAND AVE 5650 S ASHLAND AVE 5650 S ASHLAND AVE 5650 S ASHLAND AVE 5829 S LOOMIS BLVD 1342 W 59TH ST 6154 S ABRENDEN ST 5900 S BISHOP ST 1325 W 59TH ST 5635 S ELIZABETH ST 6209 S ADA ST 5727 S ASHLAND AVE 5731 S ASHLAND AVE 5730 S GREEN ST 5750 | Owned by City | RS-3 RT-4 B1-1 B3-2 B3-2 M1-1 M1-1 RS-3 C1-1 C1-1 C1-1 RS-3 RT-4 PD 1142 PD 1142 PD 1142 RS-3 RS-3 RS-3 RS-3 RS-3 RS-3 RS-3 RS-3 | 16 WEST ENGLEWOOD 16 ENGLEWOOD 16 ENGLEWOOD 16 ENGLEWOOD 16 ENGLEWOOD 16 ENGLEWOOD 16 WEST ENGLEWOOD 16 WEST ENGLEWOOD 16 ENGLEWOOD 16 WEST ENGLEWOOD 16 ENGLEWOOD 16 ENGLEWOOD 16 WEST ENGLEWOOD 16 ENGLEWOOD 16 WEST | Unverified | 11/10/1999 - 7/9/1999 - |
| 20-17-317-038-0000 20-17-320-047-0000 20-18-215-042-0000 20-18-215-042-0000 20-18-215-042-0000 20-18-215-042-0000 20-17-128-005-0000 20-17-128-015-0000 20-17-128-015-0000 20-17-302-003-0000 20-17-302-003-0000 20-17-302-003-0000 20-17-315-015-0000 20-17-315-015-0000 20-17-316-013-0000 20-17-316-013-0000 20-17-316-013-0000 20-17-315-001-0000 20-17-315-001-0000 20-17-315-001-0000 20-17-315-001-0000 20-17-315-001-0000 20-17-315-001-0000 20-17-315-001-0000 20-17-315-001-0000 20-17-315-001-0000 20-17-315-001-0000 20-17-315-001-0000 20-17-315-0000 20-17-315-0000 20-17-315-0000 20-17-315-0000 20-17-315-0000 20-17-315-0000 20-17-315-0000 20-17-315-0000 20-17-315-0000 20-17-315-0000 20-17-315-0000 20-17-315-0000 20-17-315-0000 20-20-309-014-0000 20-20-309-014-0000 20-20-309-014-0000 20-20-309-014-0000 20-20-309-010-0000 20-20-319-010-0000 20-20-319-010-0000 20-20-319-010-0000 20-20-319-010-0000 20-20-310-0000 20-20-310-0000 20-20-310-0000 20-20-310-0000 20-20-310-0000 20-20-310-0000 20-20-310-0000 20-20-310-0000 20-20-31-0000 20-20-31-0000 20-20-31-0000 20-20-31-0000 20-20-31-0000 20-20-31-0000 20-20-31-0000 20-20-31-0000 20-20-31-0000 20-20-31-0000 20-20-31-0000 20-20-31-0000 20-20-31-0000 20-20-31-0000 20-20-31-0000 20-20-31-0000 20-20-31-0000 20-20-31-0000 20-20-31-0000 20-20-31-0000 20-20-31-0000 20-20-31-0000 20-20-31-0000 20-20-31-0000 20-20-31-0000 20-20-31-0000 20-20-31-0000 20-20-31-0000 20-20-31-0000 20-20-31-0000 20-20-31-0000 20-20-31-0000 20-20-31-0000 20-20-31-0000 20-20-31-0000 20-20-31-0000 20-20-31-0000 20-20-31-0000 20-20-31-0000 20-20-31-0000 20-20-31-0000 20-20-31-0000 20-20-31-0000 20-20-31-0000 20-20-31-0000 20-20-31-0000 20-20-31-0000 20-20-31-0000 20-20-31-0000 20-20-31-0000 20-20-31-0000 20-20-31-0000 20-20-31-0000 20-20-31-0000 20-20-31-0000 20-20-31-0000 20-20-31-0000 20-20-31-0000 20-20-31-0000 20-20-31-0000 20-20-31-0000 20-20-31-0000 20-20-31-0000 20-20-31-0000 20-31-00000 20-31-0000000000000000000000000000000000 | 1516 W 62ND ST 6156 S ADA ST 5788 S RACINE AVE 5616 S ASHLAND AVE 5650 S ASHLAND AVE 5650 S ASHLAND AVE 5829 S LOOMIS BLVD 1342 W 59TH ST 6154 S ABENDEEN ST 5900 S BISHOP ST 1325 W 59TH ST 6353 S ELIZABETH ST 6209 S ADA ST 5727 S ASHLAND AVE 5731 S ASHLAND ST 6201 S MARSHFIELD AVE 5750 S S GREEN ST 5750 S GREE | Owned by City | RS-3 RT-4 B1-1 B3-2 B3-2 M1-1 K1-1 RS-3 C1-1 C1-1 RS-3 RT-4 PD 1142 PD 1142 PD 1142 RS-3 RS-3 RS-3 RS-3 RS-3 RS-3 RS-3 RS-3 | 16 WEST ENGLEWOOD 16 ENGLEWOOD 16 ENGLEWOOD 16 ENGLEWOOD 16 ENGLEWOOD 16 WEST ENGLEWOOD 16 NEW CITY 16 NEW CITY 16 NEW CITY 16 ENGLEWOOD 16 ENGLEWOOD 16 ENGLEWOOD 16 ENGLEWOOD 16 ENGLEWOOD | Unverified | 11/10/1999 - 7/9/1999 - |
| 20-17-317-038-0000 20-17-320-047-0000 20-18-215-045-0000 20-18-215-042-0000 20-18-215-042-0000 20-18-215-042-0000 20-17-128-005-0000 20-17-128-005-0000 20-17-138-005-0000 20-17-303-0000 20-17-303-0000 20-17-303-0000 20-17-315-015-0000 20-17-315-015-0000 20-17-315-001-0000 20-17-315-001-0000 20-17-315-001-0000 20-17-315-001-0000 20-17-315-001-0000 20-17-315-001-0000 20-17-315-001-0000 20-17-315-001-0000 20-17-315-001-0000 20-17-315-001-0000 20-17-315-001-0000 20-17-315-001-0000 20-17-315-001-0000 20-17-315-001-0000 20-17-315-001-0000 20-17-315-001-0000 20-17-315-001-0000 20-17-315-001-0000 20-17-315-001-0000 20-17-315-001-0000 20-17-315-001-0000 20-17-315-001-0000 20-17-315-001-0000 20-17-315-001-0000 20-17-315-001-0000 20-20-309-011-0000 20-20-309-011-0000 20-20-309-011-0000 20-20-309-011-0000 20-20-309-011-0000 20-20-318-016-0000 20-20-318-016-0000 20-20-318-016-0000 20-20-318-016-0000 20-07-318-034-0000 20-07-318-034-0000 20-07-318-034-0000 20-07-318-036-0000 20-07-318-036-0000 20-07-318-036-0000 20-07-318-036-0000 20-07-318-036-0000 20-07-318-036-0000 20-07-318-036-0000 20-07-318-036-0000 20-07-318-036-0000 20-07-318-036-0000 20-07-318-036-0000 20-07-318-036-0000 20-07-318-036-0000 20-07-318-036-0000 20-07-318-036-0000 20-07-318-036-0000 20-07-318-036-0000 20-07-318-036-0000 20-07-318-036-0000 20-07-318-036-0000 20-07-318-036-0000 20-07-318-036-0000 20-07-318-036-0000 20-07-318-036-0000 20-07-318-036-0000 20-07-318-036-0000 20-07-318-036-0000 20-07-318-036-0000 20-07-318-036-0000 20-07-318-036-0000 20-07-318-036-0000 20-07-318-036-0000 20-07-318-036-0000 20-07-318-036-0000 20-07-318-036-0000 20-07-318-036-0000 20-07-318-036-0000 20-07-318-036-0000 20-07-318-036-0000 20-07-318-036-0000 20-07-318-036-0000 20-07-318-036-0000 20-07-318-036-0000 20-07-318-036-0000 20-07-318-036-0000 20-07-318-036-0000 20-07-318-036-0000 20-07-318-036-0000 20-07-318-036-0000 20-07-318-036-0000 20-07-318-036-0000 20-07-318-036-0000 20-07-318-036-0000 20-07-318-036-00000 20-07-318-036-0000 20-07-318-036-0000 20-07-318-036-0000 20-07 | 1516 W 62ND ST 6156 S ADA ST 5788 S RACINE AVE 5616 S ASHLAND AVE 5650 S ASHLAND AVE 5650 S ASHLAND AVE 5829 S LOOMIS BLVD 1342 W 59TH ST 6154 S ABERDEEN ST 5900 S BISHOP ST 1325 W 59TH ST 5841 S ADB ST 5635 S ELIZABETH ST 6209 S ADA ST 5727 S ASHLAND AVE 5731 S ASHLAND ST 6201 S MARSHFIELD AVE 5750 S GREEN ST 5750 S GREEN ST 1201 W 63RD ST 1201 W 63RD ST 1201 W 63RD ST 1201 W 63RD ST 1203 S WINCHESTER AVE 6716 S CARPENTER ST 6833 S JUSTINE ST 1223 W 63RD ST 6833 S JUSTINE ST 1223 W 63RD ST 6833 S MAY ST 6823 S MAY ST 6823 S MAY ST 6823 S MAY ST 6823 S MAY ST 6425 S ASHLAND AVE 1038 W 69TH ST 6539 S JUSTINE ST 1144 W MARQUETTE RD 6604 S JUSTINE ST 1415 S SEELEY AVE 5230 S ASHLAND AVE 5345 S WINCHESTER RVE 5345 S SPAULINA ST 810 W 60TH ST 807 W 61ST ST 807 W 61ST ST 807 S HALSTED ST 905 S HALSTED ST 935 W 59TH ST | Owned by City | RS-3 RT-4 B1-1 B3-2 B3-2 M1-1 M1-1 RS-3 C1-1 C1-1 C1-1 RS-3 RT-4 PD 1142 PD 1142 RS-3 RS-3 RS-3 RS-3 RS-3 RS-3 RS-3 RS-3 | 16 WEST ENGLEWOOD 16 ENGLEWOOD 16 WEST ENGLEWOOD 16 ENGLEWOOD | Unverified | 11/10/1999 - 7/9/1999 - |
| 20-17-317-038-0000 20-17-327-047-0000 20-18-215-042-0000 20-18-215-042-0000 20-18-215-042-0000 20-18-215-042-0000 20-17-128-005-0000 20-17-128-015-0000 20-17-128-015-0000 20-17-30-0000 20-17-30-0000 20-17-30-0000 20-17-30-0000 20-17-315-001-0000 20-17-315-001-0000 20-17-315-001-0000 20-17-315-001-0000 20-17-315-001-0000 20-17-315-001-0000 20-17-315-001-0000 20-17-315-001-0000 20-17-315-001-0000 20-17-315-001-0000 20-17-315-001-0000 20-17-315-001-0000 20-17-315-001-0000 20-17-315-001-0000 20-17-315-001-0000 20-17-315-001-0000 20-17-315-001-0000 20-17-315-001-0000 20-17-315-001-0000 20-20-107-002-0000 20-20-107-002-0000 20-20-20-20-31-0000 20-20-20-20-20-0000 20-20-20-20-20-0000 20-20-20-31-0000 20-20-20-31-0000 20-20-21-003-0000 20-20-31-0000 20-20-31-0000 20-20-31-0000 20-20-31-0000 20-20-31-0000 20-20-31-0000 20-20-31-0000 20-20-31-0000 20-20-31-0000 20-20-31-0000 20-20-31-0000 20-20-31-0000 20-20-31-0000 20-20-31-0000 20-20-31-0000 20-20-31-0000 20-20-31-0000 20-20-31-0000 20-20-31-0000 20-20-31-0000 20-20-31-0000 20-20-31-0000 20-20-31-0000 20-20-31-0000 20-20-31-0000 20-20-31-0000 20-20-31-0000 20-20-31-0000 20-20-31-0000 20-20-31-0000 20-20-31-0000 20-20-31-0000 20-20-31-0000 20-20-31-0000 20-20-31-0000 20-20-31-0000 20-20-31-0000 20-20-31-0000 20-20-31-0000 20-20-31-0000 20-20-31-0000 20-20-31-0000 20-20-31-0000 20-20-31-0000 20-20-31-0000 20-20-31-0000 20-20-31-0000 20-20-31-0000 20-20-31-0000 20-20-31-0000 20-20-31-0000 20-20-31-0000 20-31-40-0000 20-31-40-0000 20-31-40-0000 20-31-40-0000 20-31-40-0000 20-31-40-0000 20-31-40-0000 20-31-40-0000 20-31-40-0000 20-31-40-0000 20-31-40-0000 20-31-40-0000 20-31-40-0000 20-31-40-00000 20-31-40-00000 20-31-40-00000 20-31-40-00000 20-31-40-00000 20-31-40-00000000000000000000000000000000 | 1516 W 62ND ST 6156 S ADA ST 5758 S RACINE AVE 5616 S ASHLAND AVE 5650 S ASHLAND AVE 5650 S ASHLAND AVE 5829 S LOOMIS BLVD 1342 W 59TH ST 6154 S ABERDEEN ST 5900 S BISHOP ST 1325 W 59TH ST 6541 S ADE ST 5757 S ASHLAND AVE 5731 S ASHLAND AVE 6731 S ASHLAND AVE 6735 S ASHLAND AVE 6735 S ASHLAND AVE 6735 S ASHLAND ST 6735 S ASHLAND ST 6735 S ASHLAND ST 5750 S GREEN ST 5760 S MORGAN ST 1201 W 63RD ST 1201 W 63RD ST 1201 W 63RD ST 1203 W 63RD ST 1203 W 63RD ST 6732 S WINCHESTER AVE 6716 S CARPENTER ST 6833 S JUSTINE ST 1223 W 63RD ST 6338 S RACINE AVE 6559 S MAY ST 6423 S ASHLAND AVE 1038 W 69TH ST 1043 S ASHLAND AVE 1038 W 69TH ST 1043 S ASHLAND AVE 10530 S JUSTINE ST 1144 W MARQUETTE RD 6604 S JUSTINE ST 1144 W MARQUETTE RD 6604 S JUSTINE ST 1145 S SEELEY AVE 5230 S ASHLAND AVE 5315 S PAULINA ST 810 W 60TH ST 807 W 61ST ST | Owned by City | RS-3 RT-4 B1-1 B3-2 B3-2 M1-1 M1-1 RS-3 C1-1 C1-1 C1-1 RS-3 RT-4 PD 1142 PD 1142 PD 1142 RS-3 RS-3 RS-3 RS-3 RS-3 RS-3 RS-3 RS-3 | 16 WEST ENGLEWOOD 16 ENGLEWOOD 16 ENGLEWOOD 16 ENGLEWOOD 16 WEST ENGLEWOOD 16 ENGLEWOOD 16 ENGLEWOOD 16 ENGLEWOOD 16 ENGLEWOOD 16 ENGLEWOOD 16 WEST ENGLEWOOD 16 ENGLEWOOD 16 WEST ENGLEWOOD 16 ENGLEWOOD 16 WEST ENGLEWOOD 16 WEST ENGLEWOOD 16 WEST ENGLEWOOD 16 ENGLEWOOD 16 WEST ENGLEWOOD 16 ENGLEWOOD | Unverified | 11/10/1999 - 7/9/1999 |
| 20-17-317-038-0000 20-17-320-047-0000 20-18-215-045-0000 20-18-215-042-0000 20-18-215-042-0000 20-18-215-042-0000 20-17-128-005-0000 20-17-128-005-0000 20-17-138-005-0000 20-17-303-0000 20-17-303-0000 20-17-303-0000 20-17-315-015-0000 20-17-315-015-0000 20-17-315-001-0000 20-17-315-001-0000 20-17-315-001-0000 20-17-315-001-0000 20-17-315-001-0000 20-17-315-001-0000 20-17-315-001-0000 20-17-315-001-0000 20-17-315-001-0000 20-17-315-001-0000 20-17-315-001-0000 20-17-315-001-0000 20-17-315-001-0000 20-17-315-001-0000 20-17-315-001-0000 20-17-315-001-0000 20-17-315-001-0000 20-17-315-001-0000 20-17-315-001-0000 20-17-315-001-0000 20-17-315-001-0000 20-17-315-001-0000 20-17-315-001-0000 20-17-315-001-0000 20-17-315-001-0000 20-20-309-011-0000 20-20-309-011-0000 20-20-309-011-0000 20-20-309-011-0000 20-20-309-011-0000 20-20-318-016-0000 20-20-318-016-0000 20-20-318-016-0000 20-20-318-016-0000 20-07-318-034-0000 20-07-318-034-0000 20-07-318-034-0000 20-07-318-036-0000 20-07-318-036-0000 20-07-318-036-0000 20-07-318-036-0000 20-07-318-036-0000 20-07-318-036-0000 20-07-318-036-0000 20-07-318-036-0000 20-07-318-036-0000 20-07-318-036-0000 20-07-318-036-0000 20-07-318-036-0000 20-07-318-036-0000 20-07-318-036-0000 20-07-318-036-0000 20-07-318-036-0000 20-07-318-036-0000 20-07-318-036-0000 20-07-318-036-0000 20-07-318-036-0000 20-07-318-036-0000 20-07-318-036-0000 20-07-318-036-0000 20-07-318-036-0000 20-07-318-036-0000 20-07-318-036-0000 20-07-318-036-0000 20-07-318-036-0000 20-07-318-036-0000 20-07-318-036-0000 20-07-318-036-0000 20-07-318-036-0000 20-07-318-036-0000 20-07-318-036-0000 20-07-318-036-0000 20-07-318-036-0000 20-07-318-036-0000 20-07-318-036-0000 20-07-318-036-0000 20-07-318-036-0000 20-07-318-036-0000 20-07-318-036-0000 20-07-318-036-0000 20-07-318-036-0000 20-07-318-036-0000 20-07-318-036-0000 20-07-318-036-0000 20-07-318-036-0000 20-07-318-036-0000 20-07-318-036-0000 20-07-318-036-0000 20-07-318-036-0000 20-07-318-036-0000 20-07-318-036-00000 20-07-318-036-0000 20-07-318-036-0000 20-07-318-036-0000 20-07 | 1516 W 62ND ST 6156 S ADA ST 5788 S RACINE AVE 5616 S ASHLAND AVE 5650 S ASHLAND AVE 5650 S ASHLAND AVE 5829 S LOOMIS BLVD 1342 W 59TH ST 6154 S ABERDEEN ST 5900 S BISHOP ST 1325 W 59TH ST 5841 S ADB ST 5635 S ELIZABETH ST 6209 S ADA ST 5727 S ASHLAND AVE 5731 S ASHLAND ST 6201 S MARSHFIELD AVE 5750 S GREEN ST 5750 S GREEN ST 1201 W 63RD ST 1201 W 63RD ST 1201 W 63RD ST 1201 W 63RD ST 1203 S WINCHESTER AVE 6716 S CARPENTER ST 6833 S JUSTINE ST 1223 W 63RD ST 6833 S JUSTINE ST 1223 W 63RD ST 6833 S MAY ST 6823 S MAY ST 6823 S MAY ST 6823 S MAY ST 6823 S MAY ST 6425 S ASHLAND AVE 1038 W 69TH ST 6539 S JUSTINE ST 1144 W MARQUETTE RD 6604 S JUSTINE ST 1415 S SEELEY AVE 5230 S ASHLAND AVE 5345 S WINCHESTER RVE 5345 S SPAULINA ST 810 W 60TH ST 807 W 61ST ST 807 W 61ST ST 807 S HALSTED ST 905 S HALSTED ST 935 W 59TH ST | Owned by City | RS-3 RT-4 B1-1 B3-2 B3-2 M1-1 M1-1 RS-3 C1-1 C1-1 C1-1 RS-3 RT-4 PD 1142 PD 1142 RS-3 RS-3 RS-3 RS-3 RS-3 RS-3 RS-3 RS-3 | 16 WEST ENGLEWOOD 16 ENGLEWOOD 16 WEST ENGLEWOOD 16 ENGLEWOOD | Unverified | 11/10/1999 - 7/9/1999 - |

| 20-16-300-016-0000 20-17-404-014-0000 | | | | | | |
|---------------------------------------------------------------------------------------------------------------------------------------------------------------------------------------------------------------------------------------------------------------------------------------------------------------------------------------------------------------------------------------------------------------------------------------------------------------------------------------------------------------------------------------------------------------------------------------------------------------------------------------------------------------------------------------------------------------------------------------------------------------------------------------------------------------------------------------------------------------------------------------------------------------------------------------------------------------------------------------------------------------------------------------------------------------|-------------------------------------------------------------------------------------------------------------------------------------------------------------------------------------------------------------------------------------------------------------------------------------------------------------------------------------------------------------------------------------------------------------------------------------------------------------------------------------------------------------------------------------------------------------------------------------------------------------------------------------------------------------------------------------------------------------------------------------------------------------------------------------------------------------------------------------------------------------------------------------------------------------------------------------------------------------------------------------------------------------------------------------------------------------------------------------------------------------------------------------------------------------------------------------------------------------------------------------------------------------------------------------------------------------------------------------------------------------------------------------------------------------------------------------------------------------------------------------------------------------------------------------------------------------------------------------------------------------------------------------------------------------------------------------------------------------------------------------------------------------------------------------------------------------------------------------------------------------------------------------------------------------------------------------------------------------------------------------------------------------------------------------------------------------------------------------------------------------------------------|-------------------------------------------------------------------------------------------------------------------------------------------------------------------------------------------------------------------------------------------------------------------------------------------------------------------------------------------------------------------------------------------------------------------------------------------------------------------------------------------------------------------------------------------------------------------------------------------------------------------------------------------------------------------------------------------------------------------------------------------------------------------------------------------------------------------------------------------------------------------------------------------------------------------------------------------------------------------------------------------------------------------------------------------------------------------------------------------------------------------------------------------------------------------------------|----------------------------------------------------------------------------------------------------------------------------------------------|--------------------------------------------------------------------------------------------------------------------------------------------------------------------------------------------------------------------------------------------------------------------------------------------------------------------------------------------------------------------------------------------------------------------------------------------------------------------------------------------------------------------------------------------------------------------------------------------------------------------------------------------------------------------------------------------------------------------------------------------------------------------------------------------------------------------------------------------------------------------------------------------------------------------------------------------------------------------------------------------------------------------------------------------------------------------------------------------------------------------------------------------------------------------------------------------------------------------------------------------------------------------------------------------------------------------------------------------------------------------------------------------------------------------------------------------------------------------------------------------------------------------------------------------------------------------------------------------------------------------------------------------------------------------------------------------------------------------------------------------------------------------------------------------------------------------------------------------------------------------------------------------------------------------------------------------------------------------------------------------------------------------------------------------------------------------------------------------------------------------------------|---------------------------------------------------------------------------------------------------------------------------------------------------------------------------------------------------------------------------------------------------------------------------------------------------------------------------------------------------------------------------------------------------------------------------------------------------------------------------------------------------------------------------------------------------------------------------------------------------------------------------------------------------------------------------------------------------------------------------------------------------------------------------------------------------------------------------------------------------------------------------------------------------------------------------------------------------------------------------------------------------------------------------------------------------------------------------------------------------------------------------------------------------------------------------------------------------------------------------------------------------------------------------------------------------------------------------------------------------------------------------------------------------------------------------------------------------------------------------------------------------------------------------------------------------------------------------------------------------------------------------------------------------------------------------------------------------------------------------------------------------------------------------------------------------------------------------------------------------------------------------------------------------------------------------------|---------------------------|
| | 5943 S HALSTED ST | Owned by City - | B2-2 | 16 ENGLEWOOD | Unverified | |
| | 5929 S MORGAN ST | Owned by City - | RS-3 | 16 ENGLEWOOD | Unverified | |
| 20-20-213-015-0000 | 6447 S SANGAMON ST | Owned by City - | RT-4 | 16 ENGLEWOOD | Unverified | |
| 20-17-423-057-0000 | 806 W 63RD ST | Owned by City - | PD 1227 | 16 ENGLEWOOD | Unverified | |
| 20-17-423-049-0000 | 6132 S HALSTED ST | Owned by City - | B2-2 | 16 ENGLEWOOD | Unverified | |
| 20-16-315-101-0000 | 751 W 61ST ST | Owned by City - | B2-2 | 16 ENGLEWOOD | Unverified | |
| 20-16-315-097-0000 | 751 W 61ST ST | | B2-2 | 16 ENGLEWOOD | Unverified | |
| | | Owned by City - | | | | - |
| 20-16-315-094-0000 | 751 W 61ST ST | Owned by City - | B2-2 | 16 ENGLEWOOD | Unverified | - |
| 20-17-414-042-0000 | 6050 S GREEN ST | Owned by City - | RS-3 | 16 ENGLEWOOD | Unverified | - |
| 20-16-308-010-0000 | 735 W 60TH PL | Owned by City - | RS-3 | 16 ENGLEWOOD | Unverified | - |
| 20-17-425-033-0000 | 6242 S ABERDEEN ST | Owned by City - | RS-3 | 16 ENGLEWOOD | Partially Verified | 4/9/1975 - |
| 20-17-106-026-0000 | 5530 S ELIZABETH ST | Owned by City - | RS-3 | 16 WEST ENGLEWOOD | Partially Verified | 10/1/1973 - |
| 20-17-410-016-0000 | 6043 S ABERDEEN ST | Owned by City - | RS-3 | 16 ENGLEWOOD | Verified | 7/6/2006 - |
| 20-16-315-093-0000 | 751 W 61ST ST | Owned by City - | B2-2 | 16 ENGLEWOOD | Verified | 8/8/2006 - |
| 20-07-423-031-0000 | 5316 S ASHLAND AVE | Owned by City - | C1-2 | 16 NEW CITY | Verified | 12/27/1999 - |
| 20-17-116-015-0000 | 5743 S ASHLAND AVE | Owned by City - | PD 1142 | 16 WEST ENGLEWOOD | Verified | 4/17/2002 - |
| 20-17-414-013-0000 | | | RS-3 | | | 4/17/2002 |
| | 6031 S PEORIA ST | Owned by City - | | 16 ENGLEWOOD | Partially Verified | - |
| 20-16-307-032-0000 | 6016 S UNION AVE | Owned by City - | RS-3 | 16 ENGLEWOOD | Partially Verified | |
| 20-07-431-002-0000 | 5403 S MARSHFIELD AVE | Owned by City - | RS-3 | 16 NEW CITY | Verified | 2/13/1983 - |
| 20-16-321-050-0000 | 625 W 62ND ST | Owned by City - | RS-3 | 16 ENGLEWOOD | Partially Verified | - |
| 20-16-321-055-0000 | 608 W 62ND ST | Owned by City - | RS-3 | 16 ENGLEWOOD | Partially Verified | - |
| 20-16-318-020-0000 | 725 W 61ST PL | Owned by City - | RS-3 | 16 ENGLEWOOD | Partially Verified | |
| 20-17-423-048-0000 | 6130 S HALSTED ST | Owned by City - | B2-2 | 16 ENGLEWOOD | Partially Verified | - |
| 20-16-308-007-0000 | 741 W 60TH PL | Owned by City - | RS-3 | 16 ENGLEWOOD | Partially Verified | - |
| 20-17-406-032-0000 | 5922 S GREEN ST | Owned by City - | RS-3 | 16 ENGLEWOOD | Partially Verified | |
| 20-17-423-013-0000 | 6137 S GREEN ST | Owned by City - | C1-2 | 16 ENGLEWOOD | Partially Verified | |
| 20-07-412-004-0000 | 5209 S WOOD ST | Owned by City - | RS-3 | 16 NEW CITY | Verified | 2/18/2004 - |
| 20-17-117-006-0000 | | | RS-3 | | Verified | |
| | 5715 S JUSTINE ST | Owned by City - | | 16 WEST ENGLEWOOD | | 10/8/1997 - |
| 20-17-305-003-0000 | 1319 W 59TH ST | Owned by City - | C1-1 | 16 WEST ENGLEWOOD | Unverified | - |
| 20-17-102-035-0000 | 1459 W GARFIELD BLVD | Owned by City - | RT-4 | 16 WEST ENGLEWOOD | Unverified | - |
| 20-17-102-037-0000 | 5519 S LAFLIN ST | Owned by City - | RS-3 | 16 WEST ENGLEWOOD | Unverified | - |
| 20-17-103-012-0000 | 5525 S BISHOP ST | Owned by City - | RS-3 | 16 WEST ENGLEWOOD | Unverified | |
| 20-17-103-027-0000 | 5532 S LOOMIS BLVD | Owned by City - | RS-3 | 16 WEST ENGLEWOOD | Unverified | = = |
| 20-17-408-034-0000 | 6036 S MAY ST | Owned by City - | RS-3 | 16 ENGLEWOOD | Unverified | |
| 20-17-308-041-0000 | 1538 W 61ST ST | Owned by City - | RS-3 | 16 WEST ENGLEWOOD | Unverified | |
| 20-17-129-020-0000 | 1310 W 59TH ST | Owned by City - | M1-1 | 16 WEST ENGLEWOOD | Unverified | |
| 20-17-129-020-0000 | 5545 S RACINE AVE | | B3-2 | 16 ENGLEWOOD | Unverified | |
| 20-17-425-030-0000 | 6236 S ABERDEEN ST | | | | Unverified | |
| | | Owned by City - | RS-3 | 16 ENGLEWOOD | | - |
| 20-17-426-018-0000 | 6200 S CARPENTER ST | Owned by City - | RS-3 | 16 ENGLEWOOD | Unverified | - |
| 20-17-426-019-0000 | 6202 S CARPENTER ST | Owned by City - | RS-3 | 16 ENGLEWOOD | Unverified | - |
| 20-17-116-007-0000 | 5721 S ASHLAND AVE | Owned by City - | PD 1142 | 16 WEST ENGLEWOOD | Unverified | - |
| 20-17-116-008-0000 | 5727 S ASHLAND AVE | Owned by City - | PD 1142 | 16 WEST ENGLEWOOD | Unverified | - |
| 20-17-400-046-0000 | 5958 S MAY ST | Owned by City - | RS-3 | 16 ENGLEWOOD | Unverified | = = |
| 20-18-214-035-0000 | 5630 S MARSHFIELD AVE | Owned by City - | RS-3 | 16 WEST ENGLEWOOD | Unverified | - |
| 20-18-215-015-0000 | 5637 S MARSHFIELD AVE | Owned by City - | RS-3 | 16 WEST ENGLEWOOD | Unverified | _ |
| 20-17-402-023-0000 | 5945 S ABERDEEN ST | Owned by City - | RS-3 | 16 ENGLEWOOD | Unverified | |
| 20-17-116-014-0000 | 5741 S ASHLAND AVE | | PD 1142 | 16 WEST ENGLEWOOD | Unverified | |
| | | Owned by City - | | | | |
| 20-17-122-016-0000 | 5741 S THROOP ST | Owned by City - | RS-3 | 16 WEST ENGLEWOOD | Unverified | - |
| 20-07-418-015-0000 | 5339 S WOLCOTT AVE | Owned by City - | RS-3 | 16 NEW CITY | Unverified | - |
| 20-07-422-041-0000 | 5344 S MARSHFIELD AVE | Owned by City - | RS-3 | 16 NEW CITY | Unverified | - |
| 20-07-423-004-0000 | 5309 S MARSHFIELD AVE | Owned by City - | RS-3 | 16 NEW CITY | Unverified | - |
| 20-07-409-020-0000 | 5249 S WINCHESTER AVE | Owned by City - | RS-3 | 16 NEW CITY | Unverified | - |
| 20-07-410-022-0000 | 5259 S WOLCOTT AVE | Owned by City - | RS-3 | 16 NEW CITY | Unverified | - |
| 20-17-220-002-0000 | 5705 S MORGAN ST | Owned by City - | RS-3 | 16 ENGLEWOOD | Unverified | - |
| 20-17-225-030-0000 | 1102 W 59TH ST | Owned by City - | RS-3 | 16 ENGLEWOOD | Unverified | _ |
| 20-17-226-038-0000 | 1040 W 59TH ST | Owned by City - | B3-1 | 16 ENGLEWOOD | Unverified | |
| 20-08-316-018-0000 | 5410 S JUSTINE ST | Owned by City - | RS-3 | 16 NEW CITY | Unverified | |
| | 6743 S RACINE AVE | | | 16 ENGLEWOOD | | |
| 20-20-400-018-0000 20-20-209-002-0000 | | Owned by City - | RS-3 | | Unverified | - |
| | 6407 S MAY ST | Owned by City - | RS-3 | 16 ENGLEWOOD | Unverified | - |
| 20-19-406-018-0000 | 6739 S PAULINA ST | Owned by City - | RS-3 | 16 WEST ENGLEWOOD | Unverified | - |
| 20-20-107-004-0000 | | | | | | |
| | 1219 W 63RD ST | Owned by City - | C1-2 | 16 WEST ENGLEWOOD | Unverified | |
| 20-20-109-008-0000 | 6419 S JUSTINE ST | | RS-3 | 16 WEST ENGLEWOOD | Unverified Unverified | - - |
| 20-20-109-008-0000 20-20-115-036-0000 | | Owned by City - | | | Unverified | |
| | 6419 S JUSTINE ST | Owned by City - Owned by City - | RS-3 | 16 WEST ENGLEWOOD | Unverified Unverified | |
| 20-20-115-036-0000 | 6419 S JUSTINE ST 6530 S LOOMIS BLVD | Owned by City - Owned by City - Owned by City - Owned by City - | RS-3 RT-4 | 16 WEST ENGLEWOOD 16 WEST ENGLEWOOD | Unverified Unverified Unverified | |
| 20-20-115-036-0000 20-20-117-002-0000 20-20-202-040-0000 | 6419 S JUSTINE ST 6530 S LOOMIS BLVD 6603 S JUSTINE ST 6323 S ABERDEEN ST | Owned by City - | RS-3 RT-4 RS-3 RS-3 | 16 WEST ENGLEWOOD 16 WEST ENGLEWOOD 16 WEST ENGLEWOOD 16 ENGLEWOOD | Unverified Unverified Unverified Unverified Unverified | |
| 20-20-115-036-0000 20-20-117-002-0000 20-20-202-040-0000 20-20-116-031-0000 | 6419 S JUSTINE ST 6530 S LOOMIS BLVD 6603 S JUSTINE ST 6323 S ABERDEEN ST 6640 S JUSTINE ST | Owned by City - | RS-3 RT-4 RS-3 RS-3 RS-3 | 16 WEST ENGLEWOOD 16 WEST ENGLEWOOD 16 WEST ENGLEWOOD 16 ENGLEWOOD 16 WEST ENGLEWOOD | Unverified Unverified Unverified Unverified Unverified Verified | |
| 20-20-115-036-0000 20-20-117-002-0000 20-20-202-040-0000 20-20-116-031-0000 20-19-207-002-0000 | 6419 S JUSTINE ST 6530 S LOOMIS BLVD 6603 S JUSTINE ST 6323 S ABERDEEN ST 6640 S JUSTINE ST 1607 W 63RD ST | Owned by City - | RS-3 RT-4 RS-3 RS-3 RS-3 C1-2 | 16 WEST ENGLEWOOD 16 WEST ENGLEWOOD 16 WEST ENGLEWOOD 16 ENGLEWOOD 16 WEST ENGLEWOOD 16 WEST ENGLEWOOD | Unverified Unverified Unverified Unverified Unverified Verified Verified | 4/30/2018 - 6/4/1967 - |
| 20-20-115-036-0000 20-20-117-002-0000 20-20-202-040-0000 20-20-116-031-0000 20-19-207-002-0000 20-17-130-024-0000 | 6419 S JUSTINE ST 6530 S LOOMIS BLVD 6603 S JUSTINE ST 6323 S ABERDEEN ST 6640 S JUSTINE ST 1607 W 63RD ST 5830 S ELIZABETH ST | Owned by City | RS-3 RT-4 RS-3 RS-3 RS-3 C1-2 M1-1 | 16 WEST ENGLEWOOD 16 WEST ENGLEWOOD 16 ENGLEWOOD 16 ENGLEWOOD 16 WEST ENGLEWOOD 16 WEST ENGLEWOOD 16 WEST ENGLEWOOD | Unverified Unverified Unverified Unverified Unverified Verified Verified Unverified | |
| 20-20-115-036-0000 20-20-117-002-0000 20-20-2020-400-0000 20-20-116-031-0000 20-19-207-002-0000 20-17-130-024-0000 20-20-402-007-0000 | 6419 S JUSTINE ST 6530 S LOOMIS BLVD 6603 S JUSTINE ST 6323 S ABERDEEN ST 6640 S JUSTINE ST 1607 W 63RD ST 5830 S EULZABETH ST 6719 S ABERDEEN ST | Owned by City | RS-3 RT-4 RS-3 RS-3 RS-3 C1-2 M1-1 RS-3 | 16 WEST ENGLEWOOD 16 WEST ENGLEWOOD 16 WEST ENGLEWOOD 16 ENGLEWOOD 16 WEST ENGLEWOOD 16 WEST ENGLEWOOD 16 WEST ENGLEWOOD 16 ENGLEWOOD | Unverified Unverified Unverified Unverified Unverified Verified Verified Unverified Unverified | |
| 20-20-115-036-0000 20-20-117-002-0000 20-20-202-040-0000 20-20-116-031-0000 20-19-207-002-0000 20-17-130-024-0000 20-20-402-007-0000 20-20-402-007-0000 | 6419 S JUSTINE ST 6530 S LOOMIS BLVD 6603 S JUSTINE ST 6323 S ABERDEEN ST 6640 S JUSTINE ST 1607 W 63RD ST 5830 S EUZABETH ST 6719 S ABERDEEN ST 6452 S BISHOP ST | Owned by City | RS-3 RT-4 RS-3 RS-3 RS-3 C1-2 M1-1 RS-3 RS-3 | 16 WEST ENGLEWOOD 16 WEST ENGLEWOOD 16 ENGLEWOOD 16 ENGLEWOOD 16 WEST ENGLEWOOD 16 WEST ENGLEWOOD 16 WEST ENGLEWOOD 16 ENGLEWOOD 16 ENGLEWOOD 16 TO THE TO T | Unverified Unverified Unverified Unverified Verified Verified Verified Unverified Unverified Unverified Unverified | |
| 20-20-115-036-0000 20-20-117-002-0000 20-20-20-040-0000 20-20-116-031-0000 20-19-207-002-0000 20-17-130-024-0000 20-20-402-007-0000 20-20-110-044-0000 20-07-412-008-0000 | 6419 S JUSTINE ST 6530 S LOOMIS BLVD 6603 S JUSTINE ST 6323 S ABERDEEN ST 6640 S JUSTINE ST 1607 W 63RD ST 5830 S ELIZABETH ST 6719 S ABERDEEN ST 6452 S BISHOP ST 5219 S WOOD ST | Owned by City | RS-3 RT-4 RS-3 RS-3 RS-3 C1-2 M1-1 RS-3 RS-3 RS-3 | 16 WEST ENGLEWOOD 16 WEST ENGLEWOOD 16 WEST ENGLEWOOD 16 ENGLEWOOD 16 WEST ENGLEWOOD 16 WEST ENGLEWOOD 16 WEST ENGLEWOOD 16 ENGLEWOOD 16 ENGLEWOOD 16 OKST ENGLEWOOD 16 WEST ENGLEWOOD | Unverified Unverified Unverified Unverified Unverified Verified Verified Unverified Unverified Unverified Unverified Unverified Unverified Unverified Unverified | |
| 20-20-115-036-0000 20-20-117-002-0000 20-20-20-040-0000 20-20-116-031-0000 20-19-207-002-0000 20-11-130-024-0000 20-20-402-007-0000 20-20-110-044-0000 20-07-412-008-0000 20-17-213-024-0000 | 6419 S JUSTINE ST 6530 S LOOMIS BLVD 6603 S JUSTINE ST 6323 S ABERDEEN ST 6640 S JUSTINE ST 1607 W 63RD ST 5830 S EUZABETH ST 6719 S ABERDEEN ST 6452 S BISHOP ST 5219 S WOOD ST 5624 S PEORIA ST | Owned by City | RS-3 RT-4 RS-3 RS-3 RS-3 C1-2 M1-1 RS-3 RS-3 RS-3 | 16 WEST ENGLEWOOD 16 WEST ENGLEWOOD 16 WEST ENGLEWOOD 16 ENGLEWOOD 16 WEST ENGLEWOOD 16 WEST ENGLEWOOD 16 WEST ENGLEWOOD 16 ENGLEWOOD 16 ENGLEWOOD 16 ENGLEWOOD 16 ENGLEWOOD 16 NEST ENGLEWOOD 16 NEST ENGLEWOOD | Unverified Unverified Unverified Unverified Unverified Verified Verified Verified Unverified Unverified Unverified Unverified Unverified Unverified Unverified Partially Verified | |
| 20-20-115-036-0000 20-20-117-002-0000 20-20-20-20-400-0000 20-20-20-20-400-0000 20-17-130-024-0000 20-17-130-024-0000 20-20-412-008-0000 20-07-412-008-0000 20-17-213-024-0000 20-17-301-002-0000 | 6419 S JUSTINE ST 6530 S LOOMIS BLVD 6603 S JUSTINE ST 6323 S ABERDEEN ST 6640 S JUSTINE ST 1607 W 63RD ST 5830 S ELIZABETH ST 6719 S ABERDEEN ST 6452 S BISHOP ST 5219 S WOOD ST 5624 S PEORIA ST 1523 W 59TH ST | Owned by City | RS-3 RT-4 RS-3 RS-3 RS-3 C1-2 M1-1 RS-3 RS-3 RS-3 RS-3 RS-3 | 16 WEST ENGLEWOOD 16 WEST ENGLEWOOD 16 ENGLEWOOD 16 ENGLEWOOD 16 WEST ENGLEWOOD 16 WEST ENGLEWOOD 16 WEST ENGLEWOOD 16 ENGLEWOOD 16 ENGLEWOOD 16 ENGLEWOOD 16 WEST ENGLEWOOD 16 OF TENGLEWOOD 16 OF TENGLEWOOD 16 OF TENGLEWOOD 16 OF TENGLEWOOD 16 WEST ENGLEWOOD 16 WEST ENGLEWOOD | Unverified Unverified Unverified Unverified Unverified Verified Verified Verified Unverified Unverified Unverified Unverified Unverified Partially Verified Partially Verified | |
| 20-20-115-036-0000 20-20-117-002-0000 20-20-20-040-0000 20-20-116-031-0000 20-19-207-002-0000 20-17-130-024-0000 20-20-402-007-0000 20-20-110-044-0000 20-07-412-008-0000 20-17-213-024-0000 20-17-301-002-00000 20-07-423-035-0000 | 6419 S JUSTINE ST 6530 S LOOMIS BLVD 6603 S JUSTINE ST 6323 S ABERDEEN ST 6640 S JUSTINE ST 1607 W 63RD ST 5830 S ELIZABETH ST 6719 S ABERDEEN ST 6452 S BISHOP ST 5219 S WOOD ST 5624 S PEORIA ST 1523 W 59TH ST 5314 S ASHLAND AVE | Owned by City | RS-3 RT-4 RS-3 RS-3 C1-2 M1-1 RS-3 RS-3 RS-3 RS-3 RS-3 | 16 WEST ENGLEWOOD 16 WEST ENGLEWOOD 16 WEST ENGLEWOOD 16 ENGLEWOOD 16 WEST ENGLEWOOD 16 WEST ENGLEWOOD 16 WEST ENGLEWOOD 16 ENGLEWOOD 16 ENGLEWOOD 16 WEST ENGLEWOOD 16 NEW CITY 16 ENGLEWOOD 16 WEST ENGLEWOOD 16 NEW CITY | Unverified Unverified Unverified Unverified Unverified Verified Verified Unverified Partially Verified Unverified | |
| 20-20-115-036-0000 20-20-117-002-0000 20-20-20-040-0000 20-20-116-031-0000 20-19-207-002-0000 20-11-130-024-0000 20-20-402-007-0000 20-20-110-044-0000 20-07-412-008-0000 20-17-301-002-0000 20-17-301-002-0000 20-07-423-035-0000 20-07-423-035-0000 20-20-203-020-0000 | 6419 S JUSTINE ST 6530 S LOOMIS BLVD 6603 S JUSTINE ST 6323 S ABERDEEN ST 6640 S JUSTINE ST 1607 W 63RD ST 5830 S EILZABETH ST 6719 S ABERDEEN ST 6452 S BISHOP ST 5219 S WOOD ST 5624 S PEORIA ST 1523 W 59TH ST 5314 S ASALLAND AVE 6347 S CARPENTER ST | Owned by City | RS-3 RT-4 RS-3 RS-3 C1-2 M1-1 RS-3 RS-3 RS-3 RS-3 RS-3 | 16 WEST ENGLEWOOD 16 WEST ENGLEWOOD 16 WEST ENGLEWOOD 16 ENGLEWOOD 16 WEST ENGLEWOOD 16 WEST ENGLEWOOD 16 WEST ENGLEWOOD 16 ENGLEWOOD 16 WEST ENGLEWOOD 16 WEST ENGLEWOOD 16 WEST ENGLEWOOD 16 WEST ENGLEWOOD 16 NEW CITY 16 ENGLEWOOD 16 WEST ENGLEWOOD 16 WEST ENGLEWOOD 16 WEST ENGLEWOOD 16 MEST ENGLEWOOD 16 NEW CITY 16 ENGLEWOOD | Unverified Unverified Unverified Unverified Unverified Verified Verified Verified Unverified Unverified Unverified Unverified Unverified Unverified Partially Verified Partially Verified Partially Verified Partially Verified | |
| 20-20-115-036-0000 20-20-117-002-0000 20-20-20-040-0000 20-20-116-031-0000 20-19-207-002-0000 20-17-130-024-0000 20-20-402-007-0000 20-20-110-044-0000 20-07-412-008-0000 20-17-213-024-0000 20-17-301-002-00000 20-07-423-035-0000 | 6419 S JUSTINE ST 6530 S LOOMIS BLVD 6603 S JUSTINE ST 6323 S ABERDEEN ST 6640 S JUSTINE ST 1607 W 63RD ST 5830 S ELIZABETH ST 6719 S ABERDEEN ST 6452 S BISHOP ST 5219 S WOOD ST 5624 S PEORIA ST 1523 W 59TH ST 5314 S ASHLAND AVE | Owned by City | RS-3 RT-4 RS-3 RS-3 C1-2 M1-1 RS-3 RS-3 RS-3 RS-3 RS-3 | 16 WEST ENGLEWOOD 16 WEST ENGLEWOOD 16 WEST ENGLEWOOD 16 ENGLEWOOD 16 WEST ENGLEWOOD 16 WEST ENGLEWOOD 16 WEST ENGLEWOOD 16 ENGLEWOOD 16 ENGLEWOOD 16 WEST ENGLEWOOD 16 NEW CITY 16 ENGLEWOOD 16 WEST ENGLEWOOD 16 NEW CITY | Unverified Unverified Unverified Unverified Unverified Verified Verified Unverified Partially Verified Unverified | |
| 20-20-115-036-0000 20-20-117-002-0000 20-20-20-040-0000 20-20-116-031-0000 20-19-207-002-0000 20-11-130-024-0000 20-20-402-007-0000 20-20-110-044-0000 20-07-412-008-0000 20-17-301-002-0000 20-17-301-002-0000 20-07-423-035-0000 20-07-423-035-0000 20-20-203-020-0000 | 6419 S JUSTINE ST 6530 S LOOMIS BLVD 6603 S JUSTINE ST 6323 S ABERDEEN ST 6640 S JUSTINE ST 1607 W 63RD ST 5830 S EILZABETH ST 6719 S ABERDEEN ST 6452 S BISHOP ST 5219 S WOOD ST 5624 S PEORIA ST 1523 W 59TH ST 5314 S ASALLAND AVE 6347 S CARPENTER ST | Owned by City | RS-3 RT-4 RS-3 RS-3 C1-2 M1-1 RS-3 RS-3 RS-3 RS-3 RS-3 | 16 WEST ENGLEWOOD 16 WEST ENGLEWOOD 16 WEST ENGLEWOOD 16 ENGLEWOOD 16 WEST ENGLEWOOD 16 WEST ENGLEWOOD 16 WEST ENGLEWOOD 16 ENGLEWOOD 16 WEST ENGLEWOOD 16 WEST ENGLEWOOD 16 WEST ENGLEWOOD 16 WEST ENGLEWOOD 16 NEW CITY 16 ENGLEWOOD 16 WEST ENGLEWOOD 16 WEST ENGLEWOOD 16 WEST ENGLEWOOD 16 MEST ENGLEWOOD 16 NEW CITY 16 ENGLEWOOD | Unverified Unverified Unverified Unverified Unverified Verified Verified Verified Unverified Unverified Unverified Unverified Unverified Unverified Partially Verified Partially Verified Partially Verified Partially Verified | |
| 20-20-115-036-0000 20-20-117-002-0000 20-20-20-20-0000 20-116-031-0000 20-19-207-002-0000 20-17-130-024-0000 20-20-402-007-0000 20-20-110-044-0000 20-07-412-008-0000 20-17-213-024-0000 20-17-301-002-0000 20-07-423-035-0000 20-20-20-30-20-0000 20-17-329-037-0000 | 6419 S JUSTINE ST 6530 S LOOMIS BLVD 6603 S JUSTINE ST 6323 S ABERDEEN ST 6640 S JUSTINE ST 1607 W 63RD ST 5830 S ELIZABETH ST 6719 S ABERDEEN ST 6452 S BISHOP ST 5219 S WOOD ST 5624 S PEORIA ST 1523 W 59TH ST 5314 S ASHLAND AVE 6347 S CARPENTER ST 1324 W 63RD ST | Owned by City | RS-3 RT-4 RS-3 RS-3 RS-3 C1-2 M1-1 RS-3 RS-3 RS-3 RS-3 RS-3 RS-3 C1-2 | 16 WEST ENGLEWOOD 16 WEST ENGLEWOOD 16 WEST ENGLEWOOD 16 ENGLEWOOD 16 WEST ENGLEWOOD 16 WEST ENGLEWOOD 16 WEST ENGLEWOOD 16 WEST ENGLEWOOD 16 ENGLEWOOD 16 NEW CITY 16 ENGLEWOOD 16 NEST ENGLEWOOD | Unverified Unverified Unverified Unverified Unverified Verified Verified Verified Unverified Unverified Unverified Unverified Unverified Unverified Unverified Unverified Partially Verified Partially Verified Unverified Unverified Unverified Unverified | 6/4/1967 |
| 20-20-115-036-0000 20-20-117-002-0000 20-20-20-040-0000 20-20-116-031-0000 20-19-207-002-0000 20-11-030-004-0000 20-20-402-007-0000 20-20-110-044-0000 20-07-412-008-0000 20-17-301-002-0000 20-17-301-002-0000 20-17-302-0000 20-17-332-0000 20-17-332-0000 20-17-332-0000 20-20-201-0000 20-17-332-0000 | 6419 S JUSTINE ST 6530 S LOOMIS BLVD 6603 S JUSTINE ST 6323 S ABERDEEN ST 6640 S JUSTINE ST 1607 W 63RD ST 5830 S ELIZABETH ST 6719 S ABERDEEN ST 6452 S BISHOP ST 5219 S WOOD ST 5624 S PEORIA ST 1523 W 59TH ST 5314 S ASHLAND AVE 6347 S CARPENTER ST 1324 W 63RD ST 1101 W 63RD ST 6428 S MORGAN ST | Owned by City | RS-3 RT-4 RS-3 RS-3 RS-3 C1-2 M1-1 RS-3 RS-3 RS-3 RS-3 C1-2 RS-3 C1-2 RS-3 C1-2 RS-3 | 16 WEST ENGLEWOOD 16 WEST ENGLEWOOD 16 WEST ENGLEWOOD 16 ENGLEWOOD 16 WEST ENGLEWOOD 16 WEST ENGLEWOOD 16 ENGLEWOOD 16 ENGLEWOOD 16 WEST ENGLEWOOD 16 TO WEST ENGLEWOOD 16 WEST ENGLEWOOD 16 WEST ENGLEWOOD 16 WEST ENGLEWOOD 16 ENGLEWOOD 16 ENGLEWOOD 16 ENGLEWOOD 16 ENGLEWOOD | Unverified Unverified Unverified Unverified Unverified Verified Verified Verified Unverified Unverified Unverified Unverified Unverified Unverified Partially Verified Partially Verified Partially Verified Unverified | 6/4/1967 |
| 20-20-115-036-0000 20-20-117-002-0000 20-20-20-20-0000 20-116-031-0000 20-119-207-002-0000 20-11-130-024-0000 20-20-110-044-0000 20-07-412-008-0000 20-17-213-024-0000 20-17-213-024-0000 20-17-23-024-0000 20-17-301-002-0000 20-17-301-002-0000 20-17-301-009-0000 20-20-201-009-0000 20-20-201-009-0000 20-20-201-009-0000 20-20-11-033-0000 20-17-217-026-0000 | 6419 S JUSTINE ST 6530 S LOOMIS BLVD 6603 S JUSTINE ST 6323 S ABERDEEN ST 6640 S JUSTINE ST 1607 W 63RD ST 5830 S ELIZABETH ST 6719 S ABERDEEN ST 6452 S BISHOP ST 5219 S WOOD ST 5624 S PEORIA ST 1523 W 59TH ST 5314 S ASHLAND AVE 6347 S CARPENTER ST 1324 W 63RD ST 1101 W 63RD ST 6428 S MORGAN ST 5759 S MAY ST | Owned by City | RS-3 RT-4 RS-3 RS-3 C1-2 M1-1 RS-3 RS-3 RS-3 RS-3 C1-2 RS-3 RS-3 RS-3 RS-3 RS-3 | 16 WEST ENGLEWOOD 16 WEST ENGLEWOOD 16 WEST ENGLEWOOD 16 ENGLEWOOD 16 WEST ENGLEWOOD 16 WEST ENGLEWOOD 16 WEST ENGLEWOOD 16 WEST ENGLEWOOD 16 MEST ENGLEWOOD 16 NEW CITY 16 ENGLEWOOD 16 NEW CITY 16 ENGLEWOOD 16 NEW CITY 16 ENGLEWOOD 16 TENGLEWOOD 16 ENGLEWOOD | Unverified Unverified Unverified Unverified Unverified Verified Verified Verified Verified Unverified Unverified Unverified Unverified Unverified Unverified Partially Verified Partially Verified Unverified Partially Verified Unverified Partially Verified Unverified Unverified Unverified Unverified Unverified | 6/4/1967 |
| 20-20-115-036-0000 20-20-117-002-0000 20-20-200-00000 20-20-116-031-0000 20-19-207-002-0000 20-17-130-024-0000 20-20-402-007-0000 20-20-110-044-0000 20-17-213-024-0000 20-17-213-024-0000 20-17-213-024-0000 20-17-301-002-0000 20-17-301-002-0000 20-17-329-037-0000 20-20-203-020-0000 20-20-201-039-0000 20-20-211-033-0000 20-17-217-026-0000 20-17-217-026-0000 | 6419 S JUSTINE ST 6530 S LOOMIS BLVD 6603 S JUSTINE ST 6323 S ABERDEEN ST 6640 S JUSTINE ST 1607 W 63RD ST 5830 S ELIZABETH ST 6719 S ABERDEEN ST 6452 S BISHOP ST 5219 S WOOD ST 5624 S PEORIA ST 1523 W 59TH ST 5314 S ASHLAND AVE 6347 S CARPENTER ST 1324 W 63RD ST 1101 W 63RD ST 1428 S MORGAN ST 5759 S MAY ST 5937 S ABERDEEN ST | Owned by City | RS-3 RT-4 RS-3 RS-3 RS-3 C1-2 M1-1 RS-3 RS-3 RS-3 RS-3 C1-2 RS-3 C1-2 RS-3 C1-2 RS-3 RS-3 | 16 WEST ENGLEWOOD 16 WEST ENGLEWOOD 16 WEST ENGLEWOOD 16 ENGLEWOOD 16 WEST ENGLEWOOD 16 WEST ENGLEWOOD 16 WEST ENGLEWOOD 16 ENGLEWOOD 16 ENGLEWOOD 16 ENGLEWOOD 16 NEW CITY 16 ENGLEWOOD 16 TO SENGLEWOOD 16 ENGLEWOOD 16 ENGLEWOOD 16 ENGLEWOOD 16 ENGLEWOOD 16 ENGLEWOOD 16 ENGLEWOOD | Unverified Unverified Unverified Unverified Unverified Verified Verified Verified Unverified Unverified Unverified Unverified Unverified Partially Verified Partially Verified Partially Verified Unverified | 6/4/1967 |
| 20-20-115-036-0000 20-20-117-002-0000 20-20-20-040-0000 20-20-116-031-0000 20-19-207-002-0000 20-19-207-002-0000 20-20-402-007-0000 20-20-402-007-0000 20-17-130-040-0000 20-17-213-024-0000 20-17-213-024-0000 20-17-301-002-0000 20-17-301-002-0000 20-17-301-002-0000 20-17-301-0000 20-20-201-0000 20-17-301-0000 20-20-201-0000 20-17-217-026-0000 20-17-217-026-0000 20-17-217-026-0000 20-17-217-020-0000 20-17-217-020-0000 | 6419 S JUSTINE ST 6530 S LOOMIS BLVD 6603 S JUSTINE ST 6323 S ABERDEEN ST 6640 S JUSTINE ST 1607 W 63RD ST 5830 S ELIZABETH ST 6719 S ABERDEEN ST 6452 S BISHOP ST 5219 S WOOD ST 5624 S PEORIA ST 1523 W 59TH ST 1524 W 63RD ST 1314 W 63RD ST 1310 W 63RD ST 6428 S MORGAN ST 5759 S MAY ST 5937 S ABERDEEN ST 5735 S SANGAMON ST | Owned by City | RS-3 RT-4 RS-3 RS-3 RS-3 RS-3 RS-3 RS-3 RS-3 RS-3 | 16 WEST ENGLEWOOD 16 WEST ENGLEWOOD 16 ENGLEWOOD 16 ENGLEWOOD 16 WEST ENGLEWOOD 16 WEST ENGLEWOOD 16 WEST ENGLEWOOD 16 WEST ENGLEWOOD 16 ENGLEWOOD 16 WEST ENGLEWOOD 16 ENGLEWOOD | Unverified Unverified Unverified Unverified Unverified Verified Verified Verified Unverified Unverified Unverified Unverified Unverified Unverified Unverified Partially Verified Partially Verified Unverified | 6/4/1967 |
| 20-20-115-036-0000 20-20-117-002-0000 20-20-20-040-0000 20-20-116-031-0000 20-19-207-002-0000 20-17-130-024-0000 20-20-110-044-0000 20-07-10-044-0000 20-07-10-044-0000 20-07-10-044-0000 20-07-31-024-0000 20-17-31-002-0000 20-07-323-035-0000 20-20-201-009-0000 20-17-321-035-0000 20-20-211-033-0000 20-17-217-026-0000 20-17-217-026-0000 20-17-217-026-0000 20-17-221-012-0000 20-17-211-030-0000 20-17-119-030-0000 | 6419 S JUSTINE ST 6530 S LOOMIS BLVD 6603 S JUSTINE ST 6323 S ABERDEEN ST 6640 S JUSTINE ST 1607 W 63RD ST 5830 S ELIZABETH ST 6719 S ABERDEEN ST 6452 S BISHOP ST 5219 S WOOD ST 5624 S PEORIA ST 1523 W 59TH ST 5314 S ASHLAND AVE 6347 S CARPENTER ST 1324 W 63RD ST 1101 W 63RD ST 1401 W 63RD ST 1408 S MORGAN ST 5759 S MAY ST 5937 S ABERDEEN ST 5735 S SANGAMON ST 5735 S SANGAMON ST 5712 S LOOMIS BLVD | Owned by City | RS-3 RT-4 RS-3 RS-3 RS-3 C1-2 M1-1 RS-3 RS-3 RS-3 RS-3 RS-3 RS-3 RS-3 RS-3 | 16 WEST ENGLEWOOD 16 WEST ENGLEWOOD 16 WEST ENGLEWOOD 16 ENGLEWOOD 16 WEST ENGLEWOOD 16 NEW CITY 16 ENGLEWOOD 16 NEW CITY 16 ENGLEWOOD 16 WEST ENGLEWOOD 16 TO SET ENGLEWOOD 16 ENGLEWOOD | Unverified Unverified Unverified Unverified Unverified Verified Verified Verified Verified Unverified Unverified Unverified Unverified Unverified Unverified Unverified Partially Verified Unverified | 6/4/1967 |
| 20-20-115-036-0000 20-20-117-002-0000 20-20-20-040-0000 20-20-116-031-0000 20-19-207-002-0000 20-17-130-024-0000 20-20-402-007-0000 20-20-110-044-0000 20-17-213-024-0000 20-17-301-002-0000 20-17-301-002-0000 20-17-329-037-0000 20-20-203-020-0000 20-17-329-037-0000 20-20-211-033-0000 20-17-17-217-026-0000 20-17-217-026-0000 20-17-217-010000 20-17-119-030-0000 20-17-119-030-0000 20-17-119-030-0000 | 6419 S JUSTINE ST 6530 S LOOMIS BLVD 6603 S JUSTINE ST 6323 S ABERDEEN ST 6640 S JUSTINE ST 1607 W 63RD ST 5830 S ELIZABETH ST 6719 S ABERDEEN ST 6425 S BISHOP ST 5219 S WOOD ST 5249 S WOOD ST 5249 S FOORIA ST 1523 W 597H ST 5314 S ASHLAND AVE 6347 S CARPENTER ST 1324 W 63RD ST 1101 W 63RD ST 6428 S MORGAN ST 5795 S AMY ST 5937 S ABERDEEN ST 5735 S SANGAMON ST 5732 S LOOMIS BLVD 6618 S BISHOP ST | Owned by City | RS-3 RT-4 RS-3 RS-3 RS-3 RS-3 RS-3 RS-3 RS-3 RS-3 | 16 WEST ENGLEWOOD 16 WEST ENGLEWOOD 16 WEST ENGLEWOOD 16 ENGLEWOOD 16 WEST ENGLEWOOD 16 WEST ENGLEWOOD 16 ENGLEWOOD 16 ENGLEWOOD 16 ENGLEWOOD 16 ENGLEWOOD 16 NEW CITY 16 ENGLEWOOD 16 WEST ENGLEWOOD 16 WEST ENGLEWOOD | Unverified Unverified Unverified Unverified Unverified Verified Verified Verified Unverified Unverified Unverified Unverified Unverified Partially Verified Partially Verified Partially Verified Unverified | 6/4/1967 |
| 20-20-115-036-0000 20-20-117-002-0000 20-20-20-040-0000 20-20-116-031-0000 20-19-207-002-0000 20-19-207-002-0000 20-19-10-040-0000 20-20-402-007-0000 20-20-110-044-0000 20-17-213-024-0000 20-17-213-024-0000 20-17-301-002-0000 20-17-303-0000 20-20-203-020-0000 20-17-329-037-0000 20-20-201-033-0000 20-17-217-026-0000 20-17-119-030-0000 20-17-119-030-0000 20-17-119-030-0000 20-20-11-119-030-0000 20-20-11-119-030-0000 20-20-11-119-030-0000 20-20-11-103-00000 20-17-119-030-0000 20-20-11-030-0000 | 6419 S JUSTINE ST 6530 S LOOMIS BLVD 6603 S JUSTINE ST 6323 S ABERDEEN ST 6640 S JUSTINE ST 1607 W 63RD ST 5830 S ELIZABETH ST 6719 S ABERDEEN ST 6452 S BISHOP ST 5219 S WOOD ST 5624 S PEORIA ST 1523 W 59TH ST 1523 W 59TH ST 1314 S ASHLAND AVE 6347 S CARPENTER ST 1324 W 63RD ST 1101 W 63RD ST 1401 W 63RD ST 5793 S AMERDEEN ST 5793 S ABERDEEN ST 5735 S SANGAMON ST 5712 S LOOMIS BLVD 6618 S BISHOP ST 2124 W 68TH PL | Owned by City | RS-3 RT-4 RS-3 RS-3 RS-3 RS-3 RS-3 RS-3 RS-3 RS-3 | 16 WEST ENGLEWOOD 16 WEST ENGLEWOOD 16 ENGLEWOOD 16 ENGLEWOOD 16 WEST ENGLEWOOD 16 NEW CITY 16 ENGLEWOOD 16 WEST ENGLEWOOD 16 WEST ENGLEWOOD 16 WEST ENGLEWOOD 16 WEST ENGLEWOOD | Unverified Unverified Unverified Unverified Unverified Verified Verified Verified Unverified Unverified Unverified Unverified Unverified Unverified Unverified Partially Verified Partially Verified Unverified | 6/4/1967 |
| 20-20-115-036-0000 20-20-117-002-0000 20-20-20-040-0000 20-20-116-031-0000 20-19-207-002-0000 20-17-130-024-0000 20-20-402-007-0000 20-20-110-044-0000 20-17-213-024-0000 20-17-301-002-0000 20-17-301-002-0000 20-17-329-037-0000 20-20-203-020-0000 20-17-329-037-0000 20-20-211-033-0000 20-17-17-217-026-0000 20-17-217-026-0000 20-17-217-010000 20-17-119-030-0000 20-17-119-030-0000 20-17-119-030-0000 | 6419 S JUSTINE ST 6530 S LOOMIS BLVD 6603 S JUSTINE ST 6323 S ABERDEEN ST 6640 S JUSTINE ST 1607 W 63RD ST 5830 S ELIZABETH ST 6719 S ABERDEEN ST 6425 S BISHOP ST 5219 S WOOD ST 5249 S WOOD ST 5249 S FOORIA ST 1523 W 597H ST 5314 S ASHLAND AVE 6347 S CARPENTER ST 1324 W 63RD ST 1101 W 63RD ST 6428 S MORGAN ST 5795 S AMY ST 5937 S ABERDEEN ST 5735 S SANGAMON ST 5732 S LOOMIS BLVD 6618 S BISHOP ST | Owned by City | RS-3 RT-4 RS-3 RS-3 RS-3 RS-3 RS-3 RS-3 RS-3 RS-3 | 16 WEST ENGLEWOOD 16 WEST ENGLEWOOD 16 WEST ENGLEWOOD 16 ENGLEWOOD 16 WEST ENGLEWOOD 16 WEST ENGLEWOOD 16 ENGLEWOOD 16 ENGLEWOOD 16 ENGLEWOOD 16 ENGLEWOOD 16 NEW CITY 16 ENGLEWOOD 16 WEST ENGLEWOOD 16 WEST ENGLEWOOD | Unverified Unverified Unverified Unverified Unverified Verified Verified Verified Unverified Unverified Unverified Unverified Unverified Partially Verified Partially Verified Partially Verified Unverified | 6/4/1967 |
| 20-20-115-036-0000 20-20-117-002-0000 20-20-20-040-0000 20-20-116-031-0000 20-19-207-002-0000 20-19-207-002-0000 20-19-10-040-0000 20-20-402-007-0000 20-20-110-044-0000 20-17-213-024-0000 20-17-213-024-0000 20-17-301-002-0000 20-17-303-0000 20-20-203-020-0000 20-17-329-037-0000 20-20-201-033-0000 20-17-217-026-0000 20-17-119-030-0000 20-17-119-030-0000 20-17-119-030-0000 20-20-11-119-030-0000 20-20-11-119-030-0000 20-20-11-119-030-0000 20-20-11-103-00000 20-17-119-030-0000 20-20-11-030-0000 | 6419 S JUSTINE ST 6530 S LOOMIS BLVD 6603 S JUSTINE ST 6323 S ABERDEEN ST 6640 S JUSTINE ST 1607 W 63RD ST 5830 S ELIZABETH ST 6719 S ABERDEEN ST 6452 S BISHOP ST 5219 S WOOD ST 5624 S PEORIA ST 1523 W 59TH ST 1523 W 59TH ST 1314 S ASHLAND AVE 6347 S CARPENTER ST 1324 W 63RD ST 1101 W 63RD ST 1401 W 63RD ST 5793 S AMERDEEN ST 5793 S ABERDEEN ST 5735 S SANGAMON ST 5712 S LOOMIS BLVD 6618 S BISHOP ST 2124 W 68TH PL | Owned by City | RS-3 RT-4 RS-3 RS-3 RS-3 RS-3 RS-3 RS-3 RS-3 RS-3 | 16 WEST ENGLEWOOD 16 WEST ENGLEWOOD 16 ENGLEWOOD 16 ENGLEWOOD 16 WEST ENGLEWOOD 16 NEW CITY 16 ENGLEWOOD 16 WEST ENGLEWOOD 16 WEST ENGLEWOOD 16 WEST ENGLEWOOD 16 WEST ENGLEWOOD | Unverified Unverified Unverified Unverified Unverified Verified Verified Verified Unverified Unverified Unverified Unverified Unverified Unverified Unverified Partially Verified Partially Verified Unverified | 6/4/1967 |
| 20-20-115-036-0000 20-20-117-002-0000 20-20-20-040-0000 20-20-116-031-0000 20-19-207-002-0000 20-17-130-024-0000 20-20-110-044-0000 20-20-110-044-0000 20-17-213-024-0000 20-17-213-024-0000 20-17-23-024-0000 20-17-23-020-0000 20-20-203-020-0000 20-17-213-020-0000 20-17-213-020-0000 20-17-131-020-0000 20-17-131-010-0000 20-17-131-010-0000 20-17-131-010-0000 20-17-119-030-0000 20-17-119-030-0000 20-17-119-030-0000 20-17-119-030-0000 20-17-119-030-0000 20-17-119-030-0000 20-17-119-030-0000 20-17-119-030-0000 | 6419 S JUSTINE ST 6530 S LOOMIS BLVD 6603 S JUSTINE ST 6323 S ABERDEEN ST 6640 S JUSTINE ST 1607 W 63RD ST 5830 S ELIZABETH ST 6719 S ABERDEEN ST 6452 S BISHOP ST 5219 S WOOD ST 5624 S PEORIA ST 1523 W 59TH ST 5314 S ASHLAND AVE 6347 S CARPENTER ST 1324 W 63RD ST 1101 W 63RD ST 1011 W 63RD ST 6428 S MORGAN ST 5759 S MAY ST 5937 S ABERDEEN ST 5735 S SANGAMON ST 5712 S LOOMIS BLVD 6618 S BISHOP ST 2124 W 68TH PL 6129 S ADA ST | Owned by City | RS-3 RT-4 RS-3 RS-3 RS-3 RS-3 RS-3 RS-3 RS-3 RS-3 | 16 WEST ENGLEWOOD 16 WEST ENGLEWOOD 16 WEST ENGLEWOOD 16 ENGLEWOOD 16 WEST ENGLEWOOD 16 WEST ENGLEWOOD 16 WEST ENGLEWOOD 16 WEST ENGLEWOOD 16 MEST ENGLEWOOD 16 NEW CITY 16 ENGLEWOOD 16 NEW CITY 16 ENGLEWOOD 16 NEW CITY 16 ENGLEWOOD 16 WEST ENGLEWOOD | Unverified Unverified Unverified Unverified Unverified Verified Verified Verified Verified Unverified | 6/4/1967 |
| 20-20-115-036-0000 20-20-117-002-0000 20-20-20-040-0000 20-20-116-031-0000 20-19-207-002-0000 20-19-207-002-0000 20-19-207-002-0000 20-20-402-007-0000 20-20-402-007-0000 20-17-301-002-0000 20-17-301-002-0000 20-17-301-002-0000 20-17-329-037-0000 20-20-203-0000 20-17-329-037-0000 20-20-201-009-0000 20-17-217-026-0000 20-17-217-026-0000 20-17-217-026-0000 20-17-329-037-0000 20-17-329-037-0000 20-17-321-018-0000 20-17-321-018-0000 20-17-321-018-0000 20-17-321-018-0000 20-17-321-018-0000 | 6419 S JUSTINE ST 6530 S LOOMIS BLVD 6603 S JUSTINE ST 6323 S ABERDEEN ST 6640 S JUSTINE ST 1607 W 63RD ST 5830 S ELIZABETH ST 6719 S ABERDEEN ST 6425 S BISHOP ST 5219 S WOOD ST 5249 S WOOD ST 5249 S PEORIA ST 1523 W 597H ST 5314 S ASHLAND AVE 6347 S CARPENTER ST 1324 W 63RD ST 1101 W 63RD ST 6428 S MORGAN ST 5795 S MAY ST 5937 S ABERDEEN ST 5735 S SANGAMON ST 5732 S SANGAMON ST 5732 S LOOMIS BLVD 6618 S BISHOP ST 2124 W 687H PL 6129 S ADA ST 6233 S ABERDEEN ST | Owned by City | RS-3 RT-4 RS-3 RS-3 RS-3 RS-3 RS-3 RS-3 RS-3 RS-3 | 16 WEST ENGLEWOOD 16 WEST ENGLEWOOD 16 WEST ENGLEWOOD 16 ENGLEWOOD 16 ENGLEWOOD 16 WEST ENGLEWOOD 16 WEST ENGLEWOOD 16 ENGLEWOOD 16 ENGLEWOOD 16 ENGLEWOOD 16 ENGLEWOOD 16 NEW CITY 16 ENGLEWOOD 16 NEW CITY 16 ENGLEWOOD 16 NEW CITY 16 ENGLEWOOD 16 WEST ENGLEWOOD | Unverified Unverified Unverified Unverified Unverified Verified Verified Verified Unverified Unverified Unverified Unverified Unverified Partially Verified Partially Verified Partially Verified Unverified | 6/4/1967 |
| 20-20-115-036-0000 20-20-117-002-0000 20-20-107-002-0000 20-20-116-031-0000 20-19-207-002-0000 20-17-130-024-0000 20-20-402-007-0000 20-20-402-007-0000 20-17-213-024-0000 20-17-213-024-0000 20-17-213-024-0000 20-17-233-0000 20-20-203-020-0000 20-17-302-0000 20-17-302-0000 20-17-302-0000 20-17-303-0000 20-17-317-026-0000 20-17-318-010-0000 20-17-318-010-0000 20-17-318-011-0000 20-17-318-011-0000 20-17-318-011-0000 20-17-318-011-0000 20-17-318-011-0000 20-17-318-011-0000 20-17-318-011-0000 20-17-318-011-0000 20-17-318-011-0000 20-17-318-011-0000 20-17-318-011-0000 20-17-318-011-0000 20-17-318-011-0000 20-17-318-011-0000 | 6419 S JUSTINE ST 6530 S LOOMIS BLVD 6603 S JUSTINE ST 6323 S ABERDEEN ST 6640 S JUSTINE ST 1607 W 63RD ST 5830 S ELIZABETH ST 6719 S ABERDEEN ST 6412 S BISHOP ST 5219 S WOOD ST 5624 S PEORIA ST 1523 W 59TH ST 5314 S ASHLAND AVE 6347 S CARPENTER ST 1101 W 63RD ST 1101 W 63RD ST 1101 W 63RD ST 5624 S MORGAN ST 5759 S MAY ST 5937 S ABERDEEN ST 5735 S SANGAMON ST 5712 S LOOMIS BLVD 6618 S BISHOP ST 2124 W 68TH PL 6129 S ADA ST 6233 S ABERDEEN ST 6233 S ABERDEEN ST 6233 S ABERDEEN ST 6235 S ABERDEEN ST 6235 S ABERDEEN ST 6233 S ABERDEEN ST 6235 CARPENTER ST | Owned by City | RS-3 RT-4 RS-3 RS-3 RS-3 RS-3 RS-3 RS-3 RS-3 RS-3 | 16 WEST ENGLEWOOD 16 WEST ENGLEWOOD 16 WEST ENGLEWOOD 16 ENGLEWOOD 16 WEST ENGLEWOOD 16 WEST ENGLEWOOD 16 WEST ENGLEWOOD 16 WEST ENGLEWOOD 16 MEST ENGLEWOOD 16 NEW CITY 16 ENGLEWOOD 16 NEW CITY 16 ENGLEWOOD 16 NEW CITY 16 ENGLEWOOD 16 WEST ENGLEWOOD 16 ENGLEWOOD | Unverified Unverified Unverified Unverified Unverified Verified Verified Verified Verified Unverified | 6/4/1967 |
| 20-20-115-036-0000 20-20-117-002-0000 20-20-20-040-0000 20-20-116-031-0000 20-19-207-002-0000 20-19-207-002-0000 20-19-207-002-0000 20-20-402-007-0000 20-20-402-007-0000 20-17-301-002-0000 20-17-301-002-0000 20-17-301-002-0000 20-17-329-037-0000 20-20-203-0000 20-17-329-037-0000 20-20-211-033-0000 20-17-217-026-0000 20-17-217-026-0000 20-17-217-018-0000 20-17-321-018-0000 20-17-321-018-0000 20-17-418-016-0000 20-17-418-016-0000 20-17-426-012-0000 20-17-426-012-0000 20-17-418-016-0000 20-17-418-016-0000 20-17-418-016-0000 20-17-418-016-0000 20-17-418-016-0000 20-17-112-027-0000 | 6419 S JUSTINE ST 6530 S LOOMIS BLVD 6603 S JUSTINE ST 6323 S ABERDEEN ST 6640 S JUSTINE ST 1607 W 63RD ST 5830 S ELIZABETH ST 6719 S ABERDEEN ST 6425 S BISHOP ST 5219 S WOOD ST 5249 S WOOD ST 5249 S FOOR ST 523 W 597H ST 5314 S ASHLAND AVE 6347 S CARPENTER ST 1324 W 63RD ST 1101 W 63RD ST 6428 S MORGAN ST 5795 S MAY ST 5937 S ABERDEEN ST 5735 S SANGAMON ST 5732 S SANGAMON ST 5732 S BISHOP ST 2124 W 687H PL 6129 S ADA ST 6233 S ABERDEEN ST 6233 S ABERDEEN ST 6233 S ABERDEEN ST 5623 S ABERDEEN ST 5624 S ABERDEEN ST 5625 S ABERDEEN ST 5626 S ABERDEEN ST 5640 S CARPENTER ST 6640 S HOVNE AVE | Owned by City | RS-3 RT-4 RS-3 RS-3 RS-3 RS-3 RS-3 RS-3 RS-3 RS-3 | 16 WEST ENGLEWOOD 16 WEST ENGLEWOOD 16 WEST ENGLEWOOD 16 ENGLEWOOD 16 ENGLEWOOD 16 WEST ENGLEWOOD 16 WEST ENGLEWOOD 16 ENGLEWOOD 16 ENGLEWOOD 16 ENGLEWOOD 16 ENGLEWOOD 16 ENGLEWOOD 16 NEW CITY 16 ENGLEWOOD 16 NEW CITY 16 ENGLEWOOD 16 NEW CITY 16 ENGLEWOOD 16 WEST ENGLEWOOD 16 WEST ENGLEWOOD 16 WEST ENGLEWOOD 16 WEST ENGLEWOOD 16 WEST ENGLEWOOD 16 ENGLEWOOD 16 ENGLEWOOD | Unverified Unverified Unverified Unverified Unverified Verified Verified Verified Unverified Unverified Unverified Unverified Unverified Unverified Partially Verified Partially Verified Partially Verified Unverified | 6/4/1967 |
| 20-20-115-036-0000 20-20-117-002-0000 20-20-107-002-0000 20-20-116-031-0000 20-19-207-002-0000 20-19-207-002-0000 20-19-10-004-0000 20-20-402-007-0000 20-20-110-044-0000 20-17-213-024-0000 20-17-213-024-0000 20-17-301-002-0000 20-17-303-0000 20-20-203-020-0000 20-17-329-037-0000 20-20-201-09000 20-17-217-026-0000 20-17-191-030-0000 20-17-191-030-0000 20-17-321-018-0000 20-17-321-018-0000 20-17-321-018-0000 20-17-321-018-0000 20-17-321-018-0000 20-17-418-016-0000 20-17-418-016-0000 20-17-212-0000 20-17-112-0000 20-17-112-0000 20-17-321-018-0000 20-17-321-018-0000 20-17-321-018-0000 20-17-212-019-0000 20-17-112-07-0000 20-19-108-026-0000 | 6419 S JUSTINE ST 6530 S LOOMIS BLVD 6603 S JUSTINE ST 6323 S ABERDEEN ST 6640 S JUSTINE ST 1607 W 63RD ST 5830 S ELIZABETH ST 6719 S ABERDEEN ST 6452 S BISHOP ST 5219 S WOOD ST 5219 S WOOD ST 5243 P 69718 ST 1523 W 5971 ST 1314 S ASHLAND AVE 6347 S CARPENTER ST 1324 W 63RD ST 1101 W 63RD ST 1401 W 63RD ST 15937 S ABERDEEN ST 5759 S MAY ST 5737 S ABERDEEN ST 5731 S S BISHOP ST 2124 W 6871 PL 6129 S ADA ST 6233 S ABERDEEN ST 5732 S ABERDEEN ST 5732 S ABERDEEN ST 5733 S ABERDEEN ST 5734 S ABERDEEN ST 5735 S ABERDEEN ST 5736 S ABERDEEN ST 5736 S ABERDEEN ST 5736 S ABERDEEN ST 5737 S ABERDEEN ST 5738 S ABERDEEN ST 5738 S ABERDEEN ST 6233 S ABERDEEN ST 57410 S ABERDEEN ST 5759 S ABERDEEN ST | Owned by City | RS-3 RT-4 RS-3 RS-3 RS-3 RS-3 RS-3 RS-3 RS-3 RS-3 | 16 WEST ENGLEWOOD 16 WEST ENGLEWOOD 16 ENGLEWOOD 16 ENGLEWOOD 16 WEST ENGLEWOOD 16 NEW CITY 16 ENGLEWOOD 16 NEW CITY 16 ENGLEWOOD 16 WEST ENGLEWOOD 16 WEST ENGLEWOOD 16 WEST ENGLEWOOD 16 WEST ENGLEWOOD 16 CHICLAGO LAWN | Unverified Unverified Unverified Unverified Unverified Verified Verified Verified Verified Unverified Unverified Unverified Unverified Unverified Unverified Partially Verified Partially Verified Unverified | 6/4/1967 |
| 20-20-115-036-0000 20-20-117-002-0000 20-20-20-040-0000 20-20-116-031-0000 20-19-207-002-0000 20-17-130-024-0000 20-20-402-007-0000 20-20-402-007-0000 20-17-213-024-0000 20-17-213-024-0000 20-17-213-024-0000 20-17-233-0000 20-20-203-020-0000 20-17-309-0000 20-17-309-0000 20-17-309-0000 20-17-309-0000 20-17-319-0000 20-17-319-0000 20-17-319-0000 20-17-319-0000 20-17-319-0000 20-17-319-0000 20-17-319-0000 20-17-319-0000 20-17-319-0000 20-17-319-0000 20-17-319-0000 20-17-319-0000 20-17-319-0000 20-17-319-0000 20-17-319-0000 20-17-319-0000 20-17-319-0000 20-17-319-0000 20-17-319-0000 20-17-319-0000 20-17-319-0000 20-17-319-0000 20-17-319-0000 20-17-319-0000 20-17-319-0000 20-17-319-0000 20-17-319-0000 20-17-319-0000 20-17-319-0000 20-17-108-026-0000 20-20-20-9017-0000 | 6419 S JUSTINE ST 6530 S LOOMIS BLVD 6603 S JUSTINE ST 6323 S ABERDEEN ST 6640 S JUSTINE ST 1607 W 63RD ST 5830 S ELIZABETH ST 6719 S ABERDEEN ST 6412 S SHOP ST 5219 S WOOD ST 5219 S WOOD ST 5242 S PEORIA ST 1523 W 59TH ST 5314 S ASHLAND AVE 6347 S CARPENTER ST 1324 W 63RD ST 1101 W 63RD ST 1101 W 63RD ST 1401 W 63RD ST 1593 S ABERDEEN ST 5735 S ABERDEEN ST 5735 S SANGAMON ST 5735 S SANGAMON ST 5712 S LOOMIS BLVD 6618 S BISHOP ST 12124 W 68TH PL 6129 S ADA ST 6233 S ABERDEEN ST 6233 S ABERDEEN ST 6233 S ABERDEEN ST 6235 CARPENTER ST 6410 S HOYNE AVE 6424 S CLAREMONT AVE 6445 S LAREMONT AVE 6445 S LAREMONT AVE | Owned by City | RS-3 RT-4 RS-3 RS-3 RS-3 RS-3 RS-3 RS-3 RS-3 RS-3 | 16 WEST ENGLEWOOD 16 MEST ENGLEWOOD 16 NEW CITY 16 ENGLEWOOD 16 NEW CITY 16 ENGLEWOOD 16 NEW CITY 16 ENGLEWOOD 16 WEST ENGLEWOOD 16 CHICAGO LAWN 16 ENGLEWOOD | Unverified Unverified Unverified Unverified Unverified Verified Verified Verified Verified Unverified | 6/4/1967 |
| 20-20-115-036-0000 20-20-117-002-0000 20-20-20-040-0000 20-20-116-031-0000 20-19-207-002-0000 20-19-207-002-0000 20-19-207-002-0000 20-20-402-007-0000 20-20-110-044-0000 20-17-301-002-0000 20-17-301-002-0000 20-17-301-002-0000 20-17-301-002-0000 20-17-329-037-0000 20-20-203-0000 20-17-329-037-0000 20-17-139-0000 20-17-217-026-0000 20-17-217-026-0000 20-17-217-018-0000 20-17-321-018-0000 20-17-321-018-0000 20-17-418-016-0000 20-17-418-016-0000 20-17-418-016-0000 20-17-418-016-0000 20-17-112-027-0000 20-19-108-026-0000 20-19-108-026-0000 20-19-108-026-0000 20-17-225-013-0000 20-17-225-013-0000 | 6419 S JUSTINE ST 6530 S LOOMIS BLVD 6603 S JUSTINE ST 6323 S ABERDEEN ST 6640 S JUSTINE ST 1607 W 63RD ST 5830 S ELIZABETH ST 6719 S ABERDEEN ST 6452 S BISHOP ST 5219 S WOOD ST 5219 S WOOD ST 5243 P 600 ST 5243 W 59TH ST 1523 W 59TH ST 1524 W 63RD ST 1101 W 63RD ST 1401 W 63RD ST 1401 W 63RD ST 1579 S MAY ST 579 S MAY ST 5793 S ABERDEEN ST 5735 S SANGAMON ST 5712 S LOOMIS BLVD 6618 S BISHOP ST 2124 W 68TH PL 6129 S ADA ST 6233 S ABERDEEN ST 6127 S ABERDEEN ST 6128 S ADA ST 6128 S ADA ST 6128 S ADA ST 6127 S ABERDEEN ST 6127 S ABERDEEN ST 6127 S ABERDEEN ST 6127 S ABERDEEN ST 6128 S ADA ST 6129 S ADA ST | Owned by City | RS-3 RT-4 RS-3 RS-3 RS-3 RS-3 RS-3 RS-3 RS-3 RS-3 | 16 WEST ENGLEWOOD 16 WEST ENGLEWOOD 16 WEST ENGLEWOOD 16 ENGLEWOOD 16 ENGLEWOOD 16 WEST ENGLEWOOD 16 WEST ENGLEWOOD 16 WEST ENGLEWOOD 16 WEST ENGLEWOOD 16 WEST ENGLEWOOD 16 WEST ENGLEWOOD 16 CENGLEWOOD 16 ENGLEWOOD 16 CENGLEWOOD 16 OWEST ENGLEWOOD 16 ENGLEWOOD | Unverified Unverified Unverified Unverified Unverified Verified Verified Verified Verified Unverified Unverified Unverified Unverified Unverified Partially Verified Partially Verified Partially Verified Unverified | 6/4/1967 |
| 202-0115-036-0000 20-20-117-002-0000 20-20-140-0000 20-20-140-0000 20-19-207-002-0000 20-17-30-02-0000 20-17-319-024-0000 20-17-319-024-0000 20-17-310-024-0000 20-17-31-024-0000 20-17-31-02-0000 20-17-31-02-0000 20-17-31-02-0000 20-17-31-02-0000 20-17-31-02-0000 20-17-31-02-0000 20-17-31-02-0000 20-17-31-02-0000 20-17-31-02-0000 20-17-31-02-0000 20-17-31-02-0000 20-17-31-02-0000 20-17-31-02-0000 20-17-31-01-0000 20-17-31-01-0000 20-17-31-01-0000 20-17-31-01-0000 20-17-31-01-0000 20-17-31-01-0000 20-17-31-01-0000 20-17-31-01-0000 20-17-31-01-0000 20-17-31-01-0000 20-19-315-01-0000 20-19-315-01-0000 20-19-315-01-0000 20-19-315-01-0000 20-19-315-01-0000 20-19-315-01-0000 20-19-315-01-0000 20-17-321-018-0000 20-17-321-018-0000 20-17-325-013-0000 20-17-325-035-0000 | 6419 S JUSTINE ST 6530 S LOOMIS BLVD 6603 S JUSTINE ST 6323 S ABERDEEN ST 6640 S JUSTINE ST 1607 W 63RD ST 5830 S ELIZABETH ST 6719 S ABERDEEN ST 6452 S BISHOP ST 5219 S WOOD ST 5219 S WOOD ST 5249 S PEORIA ST 1523 W 597H ST 5314 S ASHLAND AVE 6447 S CARPENTER ST 1324 W 63RD ST 1101 W 63RD ST 1401 W 63RD ST 1507 S ABERDEEN ST 5759 S MAY ST 5937 S ABERDEEN ST 5735 S SAMS AND ST 5712 S LOOMIS BLVD 6618 S BISHOP ST 1214 W 63RT PL 6129 S ADA ST 6233 S ABERDEEN ST 5736 S ABERDEEN ST 5712 S ABERDEEN ST 5712 S ABERDEEN ST 5804 S CARPENTER ST 6410 S HOYNE AVE 6445 S LAREMONT AVE 6445 S MAY ST 5804 S CARPENTER ST 6410 S HOYNE AVE 6445 S MAY ST 5804 S ABERDEEN ST 5804 S CARPENTER ST 6410 S HOYNE AVE 6445 S MAY ST 5804 S ABERDEEN ST | Owned by City | RS-3 RT-4 RS-3 RS-3 RS-3 RS-3 RS-3 RS-3 RS-3 RS-3 | 16 WEST ENGLEWOOD 16 WEST ENGLEWOOD 16 WEST ENGLEWOOD 16 ENGLEWOOD 16 WEST ENGLEWOOD 16 NEW CITY 16 ENGLEWOOD 16 NEW CITY 16 ENGLEWOOD 16 WEST ENGLEWOOD 16 WEST ENGLEWOOD 16 WEST ENGLEWOOD 16 WEST ENGLEWOOD 16 CHICLAGO LAWN 16 ENGLEWOOD | Unverified Unverified Unverified Unverified Unverified Verified Verified Verified Verified Unverified Unverified Unverified Unverified Unverified Unverified Unverified Partially Verified Partially Verified Unverified | 6/4/1967 |
| 20-20-115-036-0000 20-20-117-002-0000 20-20-20-040-0000 20-20-116-031-0000 20-19-207-002-0000 20-17-130-024-0000 20-20-402-007-0000 20-20-402-007-0000 20-17-310-02-0000 20-17-310-02-0000 20-17-310-02-0000 20-17-310-02-0000 20-17-310-02-0000 20-17-310-02-0000 20-17-310-02-0000 20-17-310-0000 20-17-310-0000 20-17-310-0000 20-17-310-0000 20-17-310-0000 20-17-310-0000 20-17-310-0000 20-17-310-0000 20-17-310-0000 20-17-310-0000 20-17-310-0000 20-17-310-0000 20-17-310-0000 20-17-310-0000 20-17-310-0000 20-17-310-0000 20-17-310-0000 20-17-310-0000 20-17-310-0000 20-17-310-0000 20-17-310-0000 20-17-310-0000 20-17-310-0000 20-17-310-0000 20-17-310-0000 20-17-310-0000 20-17-310-0000 20-17-310-0000 20-17-310-0000 20-17-310-0000 20-17-310-0000 20-17-326-013-0000 20-17-326-013-0000 20-17-326-013-0000 20-17-326-035-0000 20-20-109-035-0000 | 6419 S JUSTINE ST 6530 S LOOMIS BLVD 6603 S JUSTINE ST 6323 S ABERDEEN ST 6640 S JUSTINE ST 16670 W 63RD ST 5830 S ELIZABETH ST 6719 S ABERDEEN ST 6412 S SHOP ST 5219 S WOOD ST 5219 S WOOD ST 5245 S PEORIA ST 1323 W 59TH ST 5314 S ASHLAND AVE 6347 S CARPENTER ST 1324 W 63RD ST 1101 W 63RD ST 1101 W 63RD ST 1401 W 63RD ST 1593 S ABERDEEN ST 5735 S ABERDEEN ST 5735 S SANGAMON ST 5735 S SANGAMON ST 5712 S LOOMIS BLVD 6618 S BISHOP ST 12124 W 68TH PL 6129 S ADA ST 6233 S ABERDEEN ST 6233 S ABERDEEN ST 6235 CARPENTER ST 6410 S HOYNE AVE 6445 S MAY ST 5804 S CARPENTER ST 6410 S HOYNE AVE 6445 S MAY ST 5804 S CARPENTER ST 6410 S HOYNE AVE 6445 S MAY ST 5804 S CARPENTER ST 6410 S HOYNE AVE 6445 S MAY ST 5804 S CARPENTER ST 6410 S HOYNE AVE 6445 S MAY ST 5804 S CARPENTER ST 6410 S HOYNE AVE 6445 S LAFLIN ST 6245 S LAFLIN ST | Owned by City | RS-3 RT-4 RS-3 RS-3 RS-3 RS-3 RS-3 RS-3 RS-3 RS-3 | 16 WEST ENGLEWOOD 16 MEST ENGLEWOOD 16 MEST ENGLEWOOD 16 NEW CITY 16 ENGLEWOOD 16 NEW CITY 16 ENGLEWOOD 16 NEW CITY 16 ENGLEWOOD 16 WEST ENGLEWOOD 16 CHICAGO LAWN 16 ENGLEWOOD 16 WEST ENGLEWOOD 16 WEST ENGLEWOOD 16 WEST ENGLEWOOD | Unverified Unverified Unverified Unverified Unverified Verified Verified Verified Verified Unverified Unverified Unverified Unverified Unverified Partially Verified Partially Verified Partially Verified Unverified | 6/4/1967 |
| 20-20-115-036-0000 20-20-117-002-0000 20-20-10000 20-20-116-031-0000 20-19-207-002-0000 20-19-207-002-0000 20-19-207-002-0000 20-110-044-0000 20-20-110-044-0000 20-17-301-002-0000 20-17-301-002-0000 20-17-301-002-0000 20-17-301-002-0000 20-17-329-037-0000 20-20-203-000-0000 20-17-217-026-0000 20-17-217-026-0000 20-17-217-026-0000 20-17-217-018-0000 20-17-217-018-0000 20-17-217-018-0000 20-17-217-018-0000 20-17-217-018-0000 20-17-217-018-0000 20-17-217-018-0000 20-17-217-018-0000 20-17-217-018-0000 20-17-217-018-0000 20-17-217-018-0000 20-17-226-019-0000 20-17-226-019-0000 20-17-226-019-0000 20-17-226-019-0000 20-17-226-019-0000 20-17-226-019-0000 20-17-326-019-0000 20-17-326-019-0000 20-17-326-019-0000 20-17-326-019-0000 20-17-326-019-0000 20-17-326-035-0000 20-20-019-035-0000 20-19-035-00000 20-19-046-017-0000 | 6419 S JUSTINE ST 6530 S LOOMIS BLVD 6603 S JUSTINE ST 6232 S ABERDEEN ST 6640 S JUSTINE ST 1607 W 63RD ST 5830 S ELIZABETH ST 6719 S ABERDEEN ST 6452 S BISHOP ST 5219 S WOOD ST 5249 S FOOR ST 1523 W 59TH ST 1523 W 59TH ST 1524 W 63RD ST 1011 W 63RD ST 1101 W 63RD ST 1214 W 63RD ST 1257 S ABERDEEN ST 1258 S MORGAN ST 1259 S MAY ST 1259 S MAY ST 1259 S MAY ST 1272 S LOOMIS BLVD 6618 S BISHOP ST 12124 W 68TH PL 1212 S ADA ST 1223 S ABERDEEN ST 1224 S CLAREMONT AVE 1245 S CLAREMONT AVE 1245 S CLAREMONT AVE 1245 S LAFLIN ST 1245 S LAFLIN ST 1246 S S ABERDEEN ST 1245 S LAFLIN ST 1246 S LAFLIN ST 1246 S LAFLIN ST 1246 S S LAFLIN ST 1246 S S ABERDEEN ST 1246 S LAFLIN ST 1246 S LAFLIN ST 1257 S ABERDEEN ST 1246 S LAFLIN ST 1246 S LAFLIN ST 1257 S ABERDEEN ST 1246 S LAFLIN ST 1246 S S LAFLIN ST 1257 S ABERDEEN ST 1246 S LAFLIN ST 1246 S S LAFLIN ST | Owned by City | RS-3 RT-4 RS-3 RS-3 RS-3 RS-3 RS-3 RS-3 RS-3 RS-3 | 16 WEST ENGLEWOOD 16 WEST ENGLEWOOD 16 ENGLEWOOD 16 ENGLEWOOD 16 WEST ENGLEWOOD 16 NEST ENGLEWOOD 16 WEST ENGLEWOOD 16 WEST ENGLEWOOD 16 WEST ENGLEWOOD | Unverified Unverified Unverified Unverified Unverified Verified Verified Verified Verified Unverified Unverified Unverified Unverified Unverified Unverified Partially Verified Partially Verified Partially Verified Unverified Partially Verified Partially Verified Partially Verified | 6/4/1967 |
| 20-20-115-036-0000 20-20-117-002-0000 20-20-20-040-0000 20-20-116-031-0000 20-19-207-002-0000 20-17-130-024-0000 20-20-402-007-0000 20-20-402-007-0000 20-17-310-02-0000 20-17-310-02-0000 20-17-310-02-0000 20-17-310-02-0000 20-17-310-02-0000 20-17-310-02-0000 20-17-310-02-0000 20-17-310-0000 20-17-310-0000 20-17-310-0000 20-17-310-0000 20-17-310-0000 20-17-310-0000 20-17-310-0000 20-17-310-0000 20-17-310-0000 20-17-310-0000 20-17-310-0000 20-17-310-0000 20-17-310-0000 20-17-310-0000 20-17-310-0000 20-17-310-0000 20-17-310-0000 20-17-310-0000 20-17-310-0000 20-17-310-0000 20-17-310-0000 20-17-310-0000 20-17-310-0000 20-17-310-0000 20-17-310-0000 20-17-310-0000 20-17-310-0000 20-17-310-0000 20-17-310-0000 20-17-310-0000 20-17-310-0000 20-17-326-013-0000 20-17-326-013-0000 20-17-326-013-0000 20-17-326-035-0000 20-20-109-035-0000 | 6419 S JUSTINE ST 6530 S LOOMIS BLVD 6603 S JUSTINE ST 6323 S ABERDEEN ST 6640 S JUSTINE ST 16670 W 63RD ST 5830 S ELIZABETH ST 6719 S ABERDEEN ST 6412 S SHOP ST 5219 S WOOD ST 5219 S WOOD ST 5245 S PEORIA ST 1323 W 59TH ST 5314 S ASHLAND AVE 6347 S CARPENTER ST 1324 W 63RD ST 1101 W 63RD ST 1101 W 63RD ST 1401 W 63RD ST 1593 S ABERDEEN ST 5735 S ABERDEEN ST 5735 S SANGAMON ST 5735 S SANGAMON ST 5712 S LOOMIS BLVD 6618 S BISHOP ST 12124 W 68TH PL 6129 S ADA ST 6233 S ABERDEEN ST 6233 S ABERDEEN ST 6235 CARPENTER ST 6410 S HOYNE AVE 6445 S MAY ST 5804 S CARPENTER ST 6410 S HOYNE AVE 6445 S MAY ST 5804 S CARPENTER ST 6410 S HOYNE AVE 6445 S MAY ST 5804 S CARPENTER ST 6410 S HOYNE AVE 6445 S MAY ST 5804 S CARPENTER ST 6410 S HOYNE AVE 6445 S MAY ST 5804 S CARPENTER ST 6410 S HOYNE AVE 6445 S LAFLIN ST 6245 S LAFLIN ST | Owned by City | RS-3 RT-4 RS-3 RS-3 RS-3 RS-3 RS-3 RS-3 RS-3 RS-3 | 16 WEST ENGLEWOOD 16 MEST ENGLEWOOD 16 MEST ENGLEWOOD 16 NEW CITY 16 ENGLEWOOD 16 NEW CITY 16 ENGLEWOOD 16 NEW CITY 16 ENGLEWOOD 16 WEST ENGLEWOOD 16 CHICAGO LAWN 16 ENGLEWOOD 16 WEST ENGLEWOOD 16 WEST ENGLEWOOD 16 WEST ENGLEWOOD | Unverified Unverified Unverified Unverified Unverified Verified Verified Verified Verified Unverified Unverified Unverified Unverified Unverified Partially Verified Partially Verified Partially Verified Unverified | 6/4/1967 |
| 20-20-115-036-0000 20-20-117-002-0000 20-20-10000 20-20-116-031-0000 20-19-207-002-0000 20-19-207-002-0000 20-19-207-002-0000 20-110-044-0000 20-20-110-044-0000 20-17-301-002-0000 20-17-301-002-0000 20-17-301-002-0000 20-17-301-002-0000 20-17-329-037-0000 20-20-203-000-0000 20-17-217-026-0000 20-17-217-026-0000 20-17-217-026-0000 20-17-217-018-0000 20-17-217-018-0000 20-17-217-018-0000 20-17-217-018-0000 20-17-217-018-0000 20-17-217-018-0000 20-17-217-018-0000 20-17-217-018-0000 20-17-217-018-0000 20-17-217-018-0000 20-17-217-018-0000 20-17-226-019-0000 20-17-226-019-0000 20-17-226-019-0000 20-17-226-019-0000 20-17-226-019-0000 20-17-226-019-0000 20-17-326-019-0000 20-17-326-019-0000 20-17-326-019-0000 20-17-326-019-0000 20-17-326-019-0000 20-17-326-035-0000 20-20-019-035-0000 20-19-035-00000 20-19-046-017-0000 | 6419 S JUSTINE ST 6530 S LOOMIS BLVD 6603 S JUSTINE ST 6232 S ABERDEEN ST 6640 S JUSTINE ST 1607 W 63RD ST 5830 S ELIZABETH ST 6719 S ABERDEEN ST 6452 S BISHOP ST 5219 S WOOD ST 5249 S FOOR ST 1523 W 59TH ST 1523 W 59TH ST 1524 W 63RD ST 1011 W 63RD ST 1101 W 63RD ST 1214 W 63RD ST 1257 S ABERDEEN ST 1258 S MORGAN ST 1259 S MAY ST 1259 S MAY ST 1259 S MAY ST 1272 S LOOMIS BLVD 6618 S BISHOP ST 12124 W 68TH PL 1212 S ADA ST 1223 S ABERDEEN ST 1224 S CLAREMONT AVE 1245 S CLAREMONT AVE 1245 S CLAREMONT AVE 1245 S LAFLIN ST 1245 S LAFLIN ST 1246 S S ABERDEEN ST 1245 S LAFLIN ST 1246 S LAFLIN ST 1246 S LAFLIN ST 1246 S S LAFLIN ST 1246 S S ABERDEEN ST 1246 S LAFLIN ST 1246 S LAFLIN ST 1257 S ABERDEEN ST 1246 S LAFLIN ST 1246 S LAFLIN ST 1257 S ABERDEEN ST 1246 S LAFLIN ST 1246 S S LAFLIN ST 1257 S ABERDEEN ST 1246 S LAFLIN ST 1246 S S LAFLIN ST | Owned by City | RS-3 RT-4 RS-3 RS-3 RS-3 RS-3 RS-3 RS-3 RS-3 RS-3 | 16 WEST ENGLEWOOD 16 WEST ENGLEWOOD 16 ENGLEWOOD 16 ENGLEWOOD 16 WEST ENGLEWOOD 16 NEST ENGLEWOOD 16 WEST ENGLEWOOD 16 WEST ENGLEWOOD 16 WEST ENGLEWOOD | Unverified Unverified Unverified Unverified Unverified Verified Verified Verified Verified Unverified Unverified Unverified Unverified Unverified Unverified Partially Verified Partially Verified Partially Verified Unverified Partially Verified Partially Verified Partially Verified | 6/4/1967 |
| 202-0115-036-0000 20-20-117-002-0000 20-20-140-0000 20-20-140-0000 20-20-140-0000 20-19-207-002-0000 20-17-319-024-0000 20-20-402-007-0000 20-20-110-044-0000 20-07-412-008-0000 20-17-310-02-0000 20-17-310-02-0000 20-17-310-02-0000 20-17-310-02-0000 20-17-310-02-0000 20-17-310-02-0000 20-17-310-0000 20-17-310-0000 20-17-117-026-0000 20-17-211-012-0000 20-17-211-012-0000 20-17-211-013-0000 20-17-311-030-0000 20-17-311-030-0000 20-17-311-030-0000 20-17-311-030-0000 20-17-311-030-0000 20-17-311-030-0000 20-17-311-030-0000 20-17-311-030-0000 20-17-311-030-0000 20-17-311-030-0000 20-17-311-030-0000 20-17-311-030-0000 20-17-311-030-0000 20-17-311-030-0000 20-17-311-030-0000 20-17-311-030-0000 20-17-311-030-0000 20-17-311-030-0000 20-17-312-030-0000 20-19-315-030-0000 20-19-306-0000 20-19-306-0000 20-19-406-017-0000 20-19-406-017-0000 20-19-406-017-0000 20-19-406-017-0000 | 6419 S JUSTINE ST 6530 S LOOMIS BLVD 6603 S JUSTINE ST 6323 S ABERDEEN ST 6640 S JUSTINE ST 1607 W 63RD ST 5830 S ELIZABETH ST 6719 S ABERDEEN ST 6452 S BISHOP ST 5219 S WOOD ST 5219 S WOOD ST 52624 S PEORIA ST 1523 W 597H ST 5314 S ASHLAND AVE 6437 S CARPENTER ST 1324 W 63RD ST 1101 W 63RD ST 1401 W 63RD ST 15759 S MAY ST 5937 S ABERDEEN ST 5759 S MAY ST 5937 S ABERDEEN ST 57315 S ABST ST 5712 S LOOMIS BLVD 6618 S BISHOP ST 1214 W 63RT HP 6129 S ADA ST 6233 S ABERDEEN ST 5736 S ABERDEEN ST 5736 S ABERDEEN ST 5804 S CARPENTER ST 6410 S HOYNE AVE 6445 S MAY ST 5804 S CARPENTER ST 6410 S HOYNE AVE 6445 S MAY ST 5804 S ABERDEEN ST 5804 S CARPENTER ST 6410 S HOYNE AVE 6445 S MAY ST 5804 S ABERDEEN ST 5626 S LAFLIN ST 6426 S LAFLIN ST 6426 S LAFLIN ST 6437 S F SELLEY AVE | Owned by City | RS-3 RT-4 RS-3 RS-3 RS-3 RS-3 RS-3 RS-3 RS-3 RS-3 | 16 WEST ENGLEWOOD 16 WEST ENGLEWOOD 16 WEST ENGLEWOOD 16 ENGLEWOOD 16 WEST ENGLEWOOD 16 NEW CITY 16 ENGLEWOOD 16 NEW CITY 16 ENGLEWOOD 16 WEST ENGLEWOOD 16 WEST ENGLEWOOD 16 WEST ENGLEWOOD 16 WEST ENGLEWOOD | Unverified Unverified Unverified Unverified Unverified Verified Verified Verified Verified Unverified Unverified Unverified Unverified Unverified Unverified Unverified Partially Verified Partially Verified Unverified | 6/4/1967 |
| 20-20-115-036-0000 20-20-117-002-0000 20-20-20-040-0000 20-20-116-031-0000 20-19-207-002-0000 20-19-207-002-0000 20-19-207-002-0000 20-20-110-044-0000 20-20-110-044-0000 20-17-301-002-0000 20-17-301-002-0000 20-17-301-002-0000 20-17-301-002-0000 20-17-329-037-0000 20-20-203-0000 20-17-329-037-0000 20-17-217-026-0000 20-17-217-026-0000 20-17-217-026-0000 20-17-217-018-0000 20-17-318-018-0000 20-17-318-018-0000 20-17-321-018-0000 20-17-418-016-0000 20-17-418-016-0000 20-17-321-018-0000 20-17-321-018-0000 20-17-321-018-0000 20-17-321-018-0000 20-17-321-018-0000 20-17-321-018-0000 20-17-321-019-0000 20-17-321-019-0000 20-17-321-019-0000 20-17-321-019-0000 20-17-321-019-0000 20-19-118-028-0000 20-19-108-026-0000 20-19-09-017-0000 20-19-108-035-0000 20-19-09-035-0000 20-19-108-017-0000 20-17-308-043-0000 | 6419 S JUSTINE ST 6530 S LOOMIS BLVD 6603 S JUSTINE ST 6232 S ABERDEEN ST 6640 S JUSTINE ST 1607 W 63RD ST 5830 S ELIZABETH ST 6719 S ABERDEEN ST 6452 S BISHOP ST 5219 S WOOD ST 5219 S WOOD ST 5245 S PEORIA ST 1523 W 59TH ST 1314 S ASHLAND AVE 6347 S CARPENTER ST 1324 W 63RD ST 1011 W 63RD ST 1011 W 63RD ST 5795 S MAY ST 5793 S ABERDEEN ST 5793 S ABERDEEN ST 5712 S LOOMIS BLVD 6618 S BISHOP ST 2124 W 68TH PL 6129 S ADA ST 6233 S ABERDEEN ST 6127 S ABERDEEN ST 6127 S ABERDEEN ST 6127 S ABERDEEN ST 6127 S ABERDEEN ST 6128 S ADA ST 6245 S LAFLIN ST 6426 S LAFLIN ST 6426 S LAFLIN ST 6426 S LAFLIN ST 6426 S LAFLIN ST 6435 S LAFLIN ST 6431 S SELLEY AVE 1134 W 65TH ST 1524 W 61ST ST | Owned by City | RS-3 RT-4 RS-3 RS-3 RS-3 RS-3 RS-3 RS-3 RS-3 RS-3 | 16 WEST ENGLEWOOD 16 WEST ENGLEWOOD 16 WEST ENGLEWOOD | Unverified Unverified Unverified Unverified Unverified Verified Verified Verified Verified Unverified Unverified Unverified Unverified Unverified Partially Verified Partially Verified Partially Verified Unverified Partially Verified Unverified Partially Verified Partially Verified Partially Verified Partially Verified Partially Verified Partially Verified | 6/4/1967 |
| 202-0115-036-0000 20-20-117-002-0000 20-20-107-002-0000 20-20-116-031-0000 20-19-207-002-0000 20-17-319-024-0000 20-20-402-007-0000 20-20-402-007-0000 20-20-110-044-0000 20-07-412-008-0000 20-17-213-024-0000 20-17-213-024-0000 20-17-230-0000 20-17-230-0000 20-17-329-037-0000 20-20-201-009-0000 20-17-217-026-0000 20-17-217-026-0000 20-17-218-0000 20-17-218-0000 20-17-218-0000 20-17-218-0000 20-17-218-0000 20-17-218-0000 20-17-218-0000 20-17-218-0000 20-17-218-0000 20-17-218-0000 20-17-218-0000 20-17-218-018-0000 20-17-218-018-0000 20-17-218-018-0000 20-17-218-018-0000 20-17-218-018-0000 20-17-218-018-0000 20-17-218-018-0000 20-17-18-018-0000 20-17-18-018-0000 20-17-18-018-0000 20-17-18-018-0000 20-17-18-018-0000 20-17-18-018-0000 20-17-18-018-0000 20-17-18-018-0000 20-17-18-018-0000 20-17-18-018-0000 20-17-18-018-0000 20-17-18-018-0000 20-17-18-0000 20-17-18-0000 20-17-18-0000 20-17-18-0000 20-17-18-0000 20-17-18-0000 20-17-308-043-0000 20-17-308-043-0000 20-17-308-043-0000 | 6419 S JUSTINE ST 6530 S LOOMIS BLVD 6603 S JUSTINE ST 6323 S ABERDEEN ST 6640 S JUSTINE ST 1607 W 63RD ST 5830 S ELIZABETH ST 6719 S ABERDEEN ST 6452 S BISHOP ST 5219 S WOOD ST 5219 S WOOD ST 52624 S PEORIA ST 1523 W 59TH ST 5314 S ASHLAND AVE 6347 S CARPENTER ST 1324 W 63RD ST 1101 W 63RD ST 1401 W 63RD ST 1507 S ABERDEEN ST 5759 S MAY ST 5737 S ABERDEEN ST 5731 S ABERDEEN ST 5732 S SAMS AND ST 5712 S LOOMIS BLVD 6618 S BISHOP ST 1214 W 63RT HD 6129 S ADA ST 6233 S ABERDEEN ST 5735 S SAMS AND ST 5804 S CARPENTER ST 6410 S HOYNE AVE 6445 S MAY ST 5804 S CARPENTER ST 6410 S HOYNE AVE 6445 S MAY ST 5804 S ABERDEEN ST 5804 S ABERDEEN ST 5804 S ABERDEEN ST 6426 S LAFLIN ST 6426 S LAFLIN ST 6426 S LAFLIN ST 6735 S PAULINA ST 6441 S SEELEY AVE 1134 W 59TH ST 1524 W 61ST ST 15101 S RACINE AVE | Owned by City | RS-3 RT-4 RS-3 RS-3 RS-3 RS-3 RS-3 RS-3 RS-3 RS-3 | 16 WEST ENGLEWOOD 16 NEW CITY 16 ENGLEWOOD 16 WEST ENGLEWOOD 16 WEST ENGLEWOOD 16 WEST ENGLEWOOD 16 WEST ENGLEWOOD 16 ENGLEWOOD 16 WEST ENGLEWOOD 16 ENGLEWOOD 16 ENGLEWOOD 16 ENGLEWOOD 16 ENGLEWOOD 16 WEST ENGLEWOOD | Unverified Unverified Unverified Unverified Unverified Verified Verified Verified Verified Unverified Unverified Unverified Unverified Unverified Unverified Unverified Partially Verified Partially Verified Unverified Partially Verified Unverified | 6/4/1967 |
| 20-20-115-036-0000 20-20-117-002-0000 20-20-20-040-0000 20-20-116-031-0000 20-19-207-002-0000 20-17-130-024-0000 20-20-402-007-0000 20-20-110-044-0000 20-20-110-044-0000 20-17-213-024-0000 20-17-310-002-0000 20-17-310-002-0000 20-17-310-0000 20-17-310-0000 20-17-310-0000 20-17-310-0000 20-17-310-0000 20-17-310-0000 20-17-310-0000 20-17-310-0000 20-17-310-0000 20-17-310-0000 20-17-310-0000 20-17-310-0000 20-17-310-0000 20-17-310-0000 20-17-310-0000 20-17-310-0000 20-17-310-0000 20-17-310-0000 20-17-310-0000 20-17-310-0000 20-17-310-0000 20-17-310-0000 20-17-310-0000 20-17-310-0000 20-17-310-0000 20-17-310-0000 20-17-310-0000 20-17-310-0000 20-17-310-0000 20-17-310-0000 20-17-310-0000 20-17-310-0000 20-17-310-0000 20-17-310-0000 20-17-310-0000 20-17-310-0000 20-17-310-0000 20-17-310-0000 20-17-310-0000 20-17-310-0000 20-17-310-0000 20-17-310-0000 20-17-310-0000 20-17-310-0000 20-17-310-0000 20-17-310-0000 20-17-310-0000 20-17-310-0000 20-17-310-0000 20-17-310-0000 20-17-310-0000 20-17-310-0000 20-17-310-0000 | 6419 S JUSTINE ST 6530 S LOOMIS BLVD 6603 S JUSTINE ST 6323 S ABERDEEN ST 6640 S JUSTINE ST 1607 W 63RD ST 5830 S ELIZABETH ST 6719 S ABERDEEN ST 6412 S SHOP ST 5219 S WOOD ST 5219 S WOOD ST 5242 S PEORIA ST 1323 W 59TH ST 5314 S ASHLAND AVE 6347 S CARPENTER ST 1324 W 63RD ST 1101 W 63RD ST 1101 W 63RD ST 1101 W 63RD ST 1201 S MAY ST 5203 S ABERDEEN ST 5203 S ABERDEEN ST 5212 W 68TH PL 6129 S ADA ST 6233 S ABERDEEN ST 6212 S ABERDEEN ST 6210 S HOYNE AVE 6424 S CLAREMONT AVE 6424 S CLAREMONT AVE 6445 S MAY ST 5804 S CARPENTER ST 6410 S HOYNE AVE 6425 S LAFLIN ST 6426 S LAFLIN ST 6435 S PAULINA ST 6441 S SEELEY AVE 1134 W 59TH ST 1524 W 65TS ST 1610 S RACINE AVE 5759 S ELIZABETH ST | Owned by City | RS-3 RT-4 RS-3 RS-3 RS-3 RS-3 RS-3 RS-3 RS-3 RS-3 | 16 WEST ENGLEWOOD 16 NEW CITY 16 ENGLEWOOD 16 WEST ENGLEWOOD 16 WEST ENGLEWOOD | Unverified Unverified Unverified Unverified Unverified Verified Verified Verified Verified Unverified Unverified Unverified Unverified Unverified Partially Verified Partially Verified Partially Verified Unverified Partially Verified Unverified Partially Verified Partially Verified Partially Verified Partially Verified Unverified | 6/4/1967 |
| 202-0115-036-0000 20-20-117-002-0000 20-20-107-002-0000 20-20-116-031-0000 20-19-207-002-0000 20-17-319-024-0000 20-20-402-007-0000 20-20-402-007-0000 20-20-110-044-0000 20-07-412-008-0000 20-17-213-024-0000 20-17-213-024-0000 20-17-230-0000 20-17-230-0000 20-17-329-037-0000 20-20-201-009-0000 20-17-217-026-0000 20-17-217-026-0000 20-17-218-0000 20-17-218-0000 20-17-218-0000 20-17-218-0000 20-17-218-0000 20-17-218-0000 20-17-218-0000 20-17-218-0000 20-17-218-0000 20-17-218-0000 20-17-218-0000 20-17-218-018-0000 20-17-218-018-0000 20-17-218-018-0000 20-17-218-018-0000 20-17-218-018-0000 20-17-218-018-0000 20-17-218-018-0000 20-17-18-018-0000 20-17-18-018-0000 20-17-18-018-0000 20-17-18-018-0000 20-17-18-018-0000 20-17-18-018-0000 20-17-18-018-0000 20-17-18-018-0000 20-17-18-018-0000 20-17-18-018-0000 20-17-18-018-0000 20-17-18-018-0000 20-17-18-0000 20-17-18-0000 20-17-18-0000 20-17-18-0000 20-17-18-0000 20-17-18-0000 20-17-308-043-0000 20-17-308-043-0000 20-17-308-043-0000 | 6419 S JUSTINE ST 6530 S LOOMIS BLVD 6603 S JUSTINE ST 6323 S ABERDEEN ST 6640 S JUSTINE ST 1607 W 63RD ST 5830 S ELIZABETH ST 6719 S ABERDEEN ST 6452 S BISHOP ST 5219 S WOOD ST 5219 S WOOD ST 52624 S PEORIA ST 1523 W 59TH ST 5314 S ASHLAND AVE 6347 S CARPENTER ST 1324 W 63RD ST 1101 W 63RD ST 1401 W 63RD ST 1507 S ABERDEEN ST 5759 S MAY ST 5737 S ABERDEEN ST 5731 S ABERDEEN ST 5732 S SAMS AND ST 5712 S LOOMIS BLVD 6618 S BISHOP ST 1214 W 63RT HD 6129 S ADA ST 6233 S ABERDEEN ST 5735 S SAMS AND ST 5804 S CARPENTER ST 6410 S HOYNE AVE 6445 S MAY ST 5804 S CARPENTER ST 6410 S HOYNE AVE 6445 S MAY ST 5804 S ABERDEEN ST 5804 S ABERDEEN ST 5804 S ABERDEEN ST 6426 S LAFLIN ST 6426 S LAFLIN ST 6426 S LAFLIN ST 6735 S PAULINA ST 6441 S SEELEY AVE 1134 W 59TH ST 1524 W 61ST ST 15101 S RACINE AVE | Owned by City | RS-3 RT-4 RS-3 RS-3 RS-3 RS-3 RS-3 RS-3 RS-3 RS-3 | 16 WEST ENGLEWOOD 16 NEW CITY 16 ENGLEWOOD 16 WEST ENGLEWOOD 16 WEST ENGLEWOOD 16 WEST ENGLEWOOD 16 WEST ENGLEWOOD 16 ENGLEWOOD 16 WEST ENGLEWOOD 16 ENGLEWOOD 16 ENGLEWOOD 16 ENGLEWOOD 16 ENGLEWOOD 16 WEST ENGLEWOOD | Unverified Unverified Unverified Unverified Unverified Verified Verified Verified Verified Unverified Unverified Unverified Unverified Unverified Unverified Unverified Partially Verified Partially Verified Unverified Partially Verified Unverified | 6/4/1967 |

| 20-17-402-048-0000 | | | | | | |
|---------------------------------------------------------------------------------------------------------------------------------------------------------------------------------------------------------------------------------------------------------------------------------------------------------------------------------------------------------------------------------------------------------------------------------------------------------------------------------------------------------------------------------------------------------------------------------------------------------------------------------------------------------------------------------------------------------------------------------------------------------------------------------------------------------------------------------------------------------------------------------------------------------------------------------------------------------------------------------------------------------------------------------------------------------------------------------------------------------------------------------|--------------------------------------------------------------------------------------------------------------------------------------------------------------------------------------------------------------------------------------------------------------------------------------------------------------------------------------------------------------------------------------------------------------------------------------------------------------------------------------------------------------------------------------------------------------------------------------------------------------------------------------------------------------------------------------------------------------------------------------------------------------------------------------------------------------------------------------------------------------------------------------------------------------------------------------------------------------------------------------------------------------------------------------------------------------------------------------------------------------------------------------------------------------------------------------------------------------------------------------------------------------------------------------------------------------------------------------------------------------------------------------------------------------------------------------------------------------------------------------------------------------------------------------------------------------------------------------------------------------------------------------------------------------------------------------------------------------------------------------------------------------------------------------------------------------------------------------------------------------------------------------------------------------------------------------------------------------------------------------------------------------------------------------------------------------------------------------------------------------------------------|--------------------------------------------------------------------------------------------------------------------------------------------------------------------------------------------------------------------------------------------------------------------------------------------------------------------------------------------------------------------------------------------------------------------------------------------------------------------------------------------------------------------------------------------------------------------------------------------------------------------------------------------------------------------------------------------------------------------------------------------------------------------------------------------------------------------------------------------------------------------------------------------------------------------------------------------------------------------------------------------------------------------------------------------------------------------------------------------------------------------------------------------------------------------------------------------------------------------------------------------------------------------------------------------------------------------------------------------------------------------------------------------------------------------------------------------------------------------------------------------------------------------------------------------------------------------------------------------------------------------------------------------------------------------------------------------------------------------------------------------------------------------------------------------------------------------------------------------------------------------------------------------------------------------------------------------------------------------------------------------------------------------------------------------------------------------------------------------------------------------------------|--------------------------------------------------------------------------------------------------------------------------------------|-------------------------------------------------------------------------------------------------------------------------------------------------------------------------------------------------------------------------------------------------------------------------------------------------------------------------------------------------------------------------------------------------------------------------------------------------------------------------------------------------------------------------------------------------------------------------------------------------------------------------------------------------------------------------------------------------------------------------------------------------------------------------------------------------------------------------------------------------------------------------------------------------------------------------------------------------------------------------------------------------------------------------------------------------------------------------------------------------------------------------------------------------------------------------------------------------------------------------------------------------------------------------------------------------------------------------------------------------------------------------------------------------------------------------------------------------------------------------------------------------------------------------------------------------------------------------------------------------------------------------------|--------------------------------------------------------------------------------------------------------------------------------------------------------------------------------------------------------------------------------------------------------------------------------------------------------------------------------------------------------------------------------------------------------------------------------------------------------------------------------------------------------------------------------------------------------------------------------------------------------------------------------------------------------------------------------------------------------------------------------------------------------------------------------------------------------------------------------------------------------------------------------------------------------------------------------------------------------------------------------------------------------------------------------------------------------------------------------------------------------------------------------------------------------------------------------------------------------------------------------------------------------------------------------------------------------------------------------------------------------------------------------------------------------------------------------------------------------------------------------------------------------------------------------------------------------------------------------------------------------------------------------------------------------------------------------------------------------------------------------------------------------------------------------------------------------------------------------------------------------------------------------------------------------------------------------------------------------------------------------------------------------------------------------------------------------------------------------------------------------------------------------|-----------------------|
| | 5910 S CARPENTER ST | Owned by City - | B3-1 | 16 ENGLEWOOD | Unverified - | _ |
| 20-19-102-031-0000 | 6324 S BELL AVE | Owned by City - | RS-2 | 16 CHICAGO LAWN | Partially Verified - | |
| 20-17-208-012-0000 | 5629 S RACINE AVE | Owned by City - | RS-3 | 16 ENGLEWOOD | Partially Verified - | |
| 20-17-332-030-0000 | 1220 W 63RD ST | Owned by City - | C1-2 | 16 WEST ENGLEWOOD | Unverified - | |
| 20-20-102-038-0000 | 6342 S BISHOP ST | Owned by City - | RS-3 | 16 WEST ENGLEWOOD | Partially Verified - | |
| 20-17-310-002-0000 | 6003 S LAFLIN ST | Owned by City - | RS-3 | 16 WEST ENGLEWOOD | Unverified - | |
| 20-17-308-042-0000 | 1536 W 61ST ST | Owned by City - | RS-3 | 16 WEST ENGLEWOOD 16 WEST ENGLEWOOD | Partially Verified - Unverified - | - |
| 20-17-304-035-0000 20-17-218-046-0000 | 5930 S ADA ST 5754 S CARPENTER ST | Owned by City - Owned by City - | RS-3 RS-3 | 16 ENGLEWOOD | Unverified - | - |
| 20-20-400-009-0000 | 6721 S RACINE AVE | Owned by City - | RS-3 | 16 ENGLEWOOD | Unverified - | |
| 20-18-431-012-0000 | 6231 S MARSHFIELD AVE | Owned by City - | RS-3 | 16 WEST ENGLEWOOD | Unverified - | - |
| 20-19-313-013-0000 | 6831 S BELL AVE | Owned by City - | M1-1 | 16 CHICAGO LAWN | Unverified - | - |
| 20-07-419-031-0000 | 5316 S WOOD ST | Owned by City - | RS-3 | 16 NEW CITY | Unverified - | |
| 20-17-119-017-0000 | 5741 S BISHOP ST | Owned by City - | RS-3 | 16 WEST ENGLEWOOD | Unverified - | |
| 20-20-400-025-0000 | 6726 S MAY ST | Owned by City - | RS-3 | 16 ENGLEWOOD | Partially Verified - | - |
| 20-17-107-016-0000 | 5535 S ELIZABETH ST | Owned by City - | RS-3 | 16 WEST ENGLEWOOD | Unverified - | |
| 20-16-112-003-0000 20-19-402-023-0000 | 5706 S HALSTED ST 6745 S WOLCOTT AVE | Owned by City - Owned by City - | C1-2 RS-3 | 16 ENGLEWOOD 16 WEST ENGLEWOOD | Partially Verified - Partially Verified - | - |
| 20-07-418-029-0000 | 5312 S HONORE ST | Owned by City - | RS-3 | 16 NEW CITY | Unverified - | _ |
| 20-17-425-041-0000 | 1104 W 63RD ST | Owned by City - | C1-2 | 16 ENGLEWOOD | Unverified - | _ |
| 20-18-215-025-0000 | 5606 S ASHLAND AVE | Owned by City - | B3-2 | 16 WEST ENGLEWOOD | Unverified - | - |
| 20-17-316-028-0000 | 6128 S JUSTINE ST | Owned by City - | RS-3 | 16 WEST ENGLEWOOD | Unverified - | |
| 20-17-123-040-0000 | 5746 S RACINE AVE | Owned by City - | B1-1 | 16 WEST ENGLEWOOD | Unverified - | - |
| 20-20-110-037-0000 | 6434 S BISHOP ST | Owned by City - | RS-3 | 16 WEST ENGLEWOOD | Unverified - | |
| 20-17-115-014-0000 20-20-201-049-0000 | 5633 S ELIZABETH ST 1110 W 64TH ST | Owned by City - | RS-3 RS-3 | 16 WEST ENGLEWOOD 16 ENGLEWOOD | Unverified - Unverified - | - |
| 20-17-402-016-0000 | 5929 S ABERDEEN ST | Owned by City - Owned by City - | RS-3 | 16 ENGLEWOOD | Unverified - | |
| 20-07-409-046-0000 | 5254 S WOLCOTT AVE | Owned by City - | RS-3 | 16 NEW CITY | Unverified - | - |
| 20-07-415-016-0000 | 5241 S MARSHFIELD AVE | Owned by City - | RS-3 | 16 NEW CITY | Unverified - | |
| 20-17-202-020-0000 | 5516 S CARPENTER ST | Owned by City - | RS-3 | 16 ENGLEWOOD | Unverified - | - |
| 20-20-109-010-0000 | 6423 S JUSTINE ST | Owned by City - | RS-3 | 16 WEST ENGLEWOOD | Unverified - | |
| 20-07-417-044-0000 | 5348 S WOLCOTT AVE | Owned by City - | RS-3 | 16 NEW CITY | Unverified - | - |
| 20-07-420-004-0000 | 5339 S WOOD ST | Owned by City - | RS-3 | 16 NEW CITY | Unverified - | - |
| 20-20-103-014-0000 | 6327 S BISHOP ST | Owned by City - | RS-3 | 16 WEST ENGLEWOOD | Unverified - | - |
| 20-20-209-019-0000 20-19-107-038-0000 | 6449 S MAY ST 6346 S DAMEN AVE | Owned by City - Owned by City - | RS-3 RS-3 | 16 ENGLEWOOD 16 WEST ENGLEWOOD | Partially Verified - Unverified - | - |
| 20-19-107-038-0000 | 5129 S WINCHESTER AVE | Owned by City - | RS-3 | 16 NEW CITY | Unverified - | · - |
| 20-07-425-001-0000 | 5401 S WINCHESTER AVE | Owned by City - | RS-3 | 16 NEW CITY | Unverified - | - |
| 20-17-230-024-0000 | 5840 S GREEN ST | Owned by City - | M1-1 | 16 ENGLEWOOD | Unverified - | |
| 20-17-426-003-0000 | 6207 S ABERDEEN ST | Owned by City - | RS-3 | 16 ENGLEWOOD | Unverified - | |
| 20-20-210-043-0000 | 6456 S CARPENTER ST | Owned by City - | RS-3 | 16 ENGLEWOOD | Unverified - | |
| 20-17-425-021-0000 | 6210 S ABERDEEN ST | Owned by City - | RS-3 | 16 ENGLEWOOD | Unverified - | |
| 20-17-402-026-0000 | 5953 S ABERDEEN ST | Owned by City - | RS-3 | 16 ENGLEWOOD | Unverified - | |
| 20-17-303-019-0000 20-07-410-037-0000 | 5918 S LOOMIS BLVD 5238 S HONORE ST | Owned by City - Owned by City - | RS-3 RS-3 | 16 WEST ENGLEWOOD 16 NEW CITY | Unverified - Unverified - | - |
| 20-20-202-039-0000 | 6321 S ABERDEEN ST | Owned by City - | RS-3 | 16 ENGLEWOOD | Unverified - | |
| 20-17-402-015-0000 | 5923 S ABERDEEN ST | Owned by City - | RS-3 | 16 ENGLEWOOD | Partially Verified - | _ |
| 20-19-207-009-0000 | 6341 S MARSHFIELD AVE | Owned by City - | RS-3 | 16 WEST ENGLEWOOD | Unverified - | |
| 20-17-417-010-0000 | 6119 S MAY ST | Owned by City - | RS-3 | 16 ENGLEWOOD | Unverified - | |
| 20-17-403-029-0000 | 5920 S MORGAN ST | Owned by City - | RS-3 | 16 ENGLEWOOD | Partially Verified - | - |
| 20-07-417-012-0000 | 5329 S WINCHESTER AVE | Owned by City - | RS-3 | 16 NEW CITY | Unverified - | |
| 20-20-202-011-0000 20-07-417-048-0000 | 6321 S ABERDEEN ST 5358 S WOLCOTT AVE | Owned by City - Owned by City - | RS-3 RS-3 | 16 ENGLEWOOD 16 NEW CITY | Unverified - Unverified - | - |
| 20-07-417-048-0000 | 5232 S WOLCOTT AVE | Owned by City - | RS-3 | 16 NEW CITY | Unverified - | |
| 20-20-203-010-0000 | 6323 S CARPENTER ST | Owned by City - | RS-3 | 16 ENGLEWOOD | Unverified - | - |
| 20-17-122-030-0000 | 5716 S ELIZABETH ST | Owned by City - | RS-3 | 16 WEST ENGLEWOOD | Unverified - | |
| | | | RS-3 | 16 ENGLEWOOD | Partially Verified - | - |
| 20-20-225-043-0000 | 1101 W MARQUETTE RD | Owned by City - | | | | |
| 20-17-400-028-0000 | 5959 S RACINE AVE | Owned by City - | RS-3 | 16 ENGLEWOOD | Partially Verified - | - |
| 20-17-400-028-0000 20-17-403-005-0000 | 5959 S RACINE AVE 1009 W 59TH ST | Owned by City - Owned by City - | B3-1 | 16 ENGLEWOOD | Unverified - | - - |
| 20-17-400-028-0000 20-17-403-005-0000 20-18-431-003-0000 | 5959 S RACINE AVE 1009 W 59TH ST 6207 S MARSHFIELD AVE | Owned by City - Owned by City - Owned by City - | B3-1 RS-3 | 16 ENGLEWOOD 16 WEST ENGLEWOOD | Unverified - Unverified - | - - - |
| 20-17-400-028-0000 20-17-403-005-0000 20-18-431-003-0000 20-17-304-005-0000 | 5959 S RACINE AVE 1009 W 59TH ST 6207 S MARSHFIELD AVE 1345 W 59TH ST | Owned by City - Owned by City - Owned by City - Owned by City - | B3-1 RS-3 RS-3 | 16 ENGLEWOOD 16 WEST ENGLEWOOD 16 WEST ENGLEWOOD | Unverified - Unverified - Partially Verified - | - - - - - |
| 20-17-400-028-0000 20-17-403-005-0000 20-18-431-003-0000 20-17-304-005-0000 20-17-301-004-0000 | 5959 S RACINE AVE 1009 W 59TH ST 6207 S MARSHFIELD AVE 1345 W 59TH ST 1517 W 59TH ST | Owned by City - | B3-1 RS-3 RS-3 B3-1 | 16 ENGLEWOOD 16 WEST ENGLEWOOD 16 WEST ENGLEWOOD 16 WEST ENGLEWOOD | Unverified - Unverified - Partially Verified - Partially Verified - | |
| 20-17-400-028-0000 20-17-403-005-0000 20-18-431-003-0000 20-17-304-005-0000 | 5959 S RACINE AVE 1009 W 59TH ST 6207 S MARSHFIELD AVE 1345 W 59TH ST | Owned by City - Owned by City - Owned by City - Owned by City - | B3-1 RS-3 RS-3 | 16 ENGLEWOOD 16 WEST ENGLEWOOD 16 WEST ENGLEWOOD | Unverified - Unverified - Partially Verified - | |
| 20-17-400-028-0000 20-17-403-005-0000 20-18-431-003-0000 20-17-304-005-0000 20-17-301-004-0000 20-19-316-042-0000 | 5959 S RACINE AVE 1009 W 59TH ST 6207 S MARSHFIELD AVE 1345 W 59TH ST 1517 W 59TH ST 2006 W 68TH PL | Owned by City - | B3-1 RS-3 RS-3 B3-1 RS-2 | 16 ENGLEWOOD 16 WEST ENGLEWOOD 16 WEST ENGLEWOOD 16 WEST ENGLEWOOD 16 WEST ENGLEWOOD | Unverified - Unverified - Partially Verified - Partially Verified - Unverified - | |
| 20-17-400-028-0000 20-17-403-005-0000 20-17-403-005-0000 20-17-304-005-0000 20-17-301-004-0000 20-19-316-042-0000 20-17-226-027-0000 20-19-207-004-0000 20-20-408-026-0000 | 5959 S RACINE AVE 1009 W 59TH ST 6207 S MARSHFIELD AVE 1345 W 59TH ST 1517 W 59TH ST 2006 W 68TH PL 5832 S CARPENTER ST 6321 S MARSHFIELD AVE 6816 S MAY ST | Owned by City | B3-1 RS-3 RS-3 B3-1 RS-2 RS-3 RS-3 | 16 ENGLEWOOD 16 WEST ENGLEWOOD 16 WEST ENGLEWOOD 16 WEST ENGLEWOOD 16 ENGLEWOOD 16 ENGLEWOOD 16 ENGLEWOOD 16 ENGLEWOOD 16 ENGLEWOOD | Unverified - Unverified - Partially Verified - Punverified - Unverified - Unverified - Unverified - Partially Verified - Partially Verified - | |
| 20-17-400-028-0000 20-17-403-005-0000 20-18-431-003-0000 20-17-304-005-0000 20-17-301-004-0000 20-17-26-042-0000 20-17-26-027-0000 20-19-207-004-0000 20-12-004-0000 20-17-211-012-0000 | 5959 S RACINE AVE 1009 W 59TH ST 6207 S MARSHFIELD AVE 1345 W 59TH ST 1517 W 59TH ST 2006 W 68TH PL 5832 S CARPENTER ST 6321 S MARSHFIELD AVE 6816 S MAY ST 5631 S CARPENTER ST | Owned by City | B3-1 RS-3 RS-3 B3-1 RS-2 RS-3 RS-3 RS-3 | 16 ENGLEWOOD 16 WEST ENGLEWOOD 16 WEST ENGLEWOOD 16 WEST ENGLEWOOD 16 WEST ENGLEWOOD 16 ENGLEWOOD 16 ENGLEWOOD 16 ENGLEWOOD 16 ENGLEWOOD 16 ENGLEWOOD | Unverified Unverified - Partially Verified - Partially Verified - Unverified - Unverified - Unverified - Partially Verified - Unverified - Unverified - | |
| 20-17-400-028-0000 20-17-403-005-0000 20-18-431-003-0000 20-17-304-005-0000 20-17-301-004-0000 20-19-316-042-0000 20-19-207-004-0000 20-20-408-026-0000 20-17-216-1012-0000 20-17-417-012-0000 | 5959 S RACINE AVE 1009 W 59TH ST 6207 S MARSHFIELD AVE 1345 W 59TH ST 1517 W 59TH ST 2006 W 68TH PL 5832 S CARPENTER ST 6321 S MARSHFIELD AVE 6816 S MAY ST 6311 S CARPENTER ST 6119 S MAY ST | Owned by City | B3-1 RS-3 RS-3 B3-1 RS-2 RS-3 RS-3 RS-3 RS-3 | 16 ENGLEWOOD 16 WEST ENGLEWOOD 16 WEST ENGLEWOOD 16 WEST ENGLEWOOD 16 WEST ENGLEWOOD 16 ENGLEWOOD | Unverified - Unverified - Partially Verified - Unverified - Unverified - Unverified - Partially Verified - Partially Verified - Unverified - Unverified - Unverified - Unverified - | |
| 20-17-400-028-0000 20-17-403-005-0000 20-17-403-005-0000 20-17-304-005-0000 20-17-301-004-0000 20-17-216-042-0000 20-17-226-027-0000 20-17-211-012-0000 20-17-211-012-0000 20-17-308-001-0000 | 5959 S RACINE AVE 1009 W 59TH ST 6207 S MARSHFIELD AVE 1345 W 59TH ST 1517 W 59TH ST 2006 W 68TH PL 5832 S CARPENTER ST 6321 S MARSHFIELD AVE 6816 S MAY ST 5631 S CARPENTER ST 6149 S MAY ST 6001 S ASHLAND AVE | Owned by City | B3-1 RS-3 RS-3 B3-1 RS-2 RS-3 RS-3 RS-3 RS-3 RS-3 C1-2 | 16 ENGLEWOOD 16 WEST ENGLEWOOD 16 WEST ENGLEWOOD 16 WEST ENGLEWOOD 16 ENGLEWOOD | Unverified - Partially Verified - Partially Verified - Unverified - Unverified - Unverified - Partially Verified - Unverified - | |
| 20-17-400-028-0000 20-17-403-005-0000 20-18-431-003-0000 20-17-304-005-0000 20-17-301-004-0000 20-17-26-042-0000 20-17-26-027-004-0000 20-17-211-012-0000 20-17-417-022-0000 20-17-308-001-0000 20-17-308-001-0000 | 5959 S RACINE AVE 1009 W 59TH ST 6207 S MARSHFIELD AVE 1345 W 59TH ST 1517 W 59TH ST 2006 W 68TH PL 5832 S CARPENTER ST 6321 S MARSHFIELD AVE 6816 S MAY ST 5631 S CARPENTER ST 6149 S MAY ST 6101 S ASHLAND AVE 1152 W 61ST ST | Owned by City | B3-1 RS-3 RS-3 B3-1 RS-2 RS-3 RS-3 RS-3 RS-3 | 16 ENGLEWOOD 16 WEST ENGLEWOOD 16 WEST ENGLEWOOD 16 WEST ENGLEWOOD 16 WEST ENGLEWOOD 16 WEST ENGLEWOOD 16 WEST ENGLEWOOD 16 WEST ENGLEWOOD | Unverified - Partially Verified - Partially Verified - Unverified - | |
| 20-17-400-028-0000 20-17-403-005-0000 20-17-403-005-0000 20-17-304-005-0000 20-17-301-004-0000 20-17-216-042-0000 20-17-226-027-0000 20-17-211-012-0000 20-17-211-012-0000 20-17-308-001-0000 | 5959 S RACINE AVE 1009 W 59TH ST 6207 S MARSHFIELD AVE 1345 W 59TH ST 1517 W 59TH ST 2006 W 68TH PL 5832 S CARPENTER ST 6321 S MARSHFIELD AVE 6816 S MAY ST 5631 S CARPENTER ST 6149 S MAY ST 6001 S ASHLAND AVE | Owned by City | B3-1 RS-3 RS-3 B3-1 RS-2 RS-3 RS-3 RS-3 RS-3 RS-3 RS-3 RS-3 | 16 ENGLEWOOD 16 WEST ENGLEWOOD 16 WEST ENGLEWOOD 16 WEST ENGLEWOOD 16 ENGLEWOOD | Unverified - Partially Verified - Partially Verified - Unverified - Unverified - Unverified - Partially Verified - Unverified - | |
| 20-17-400-028-0000 20-17-403-005-0000 20-18-431-003-0000 20-17-304-005-0000 20-17-301-004-0000 20-19-316-042-0000 20-19-207-004-0000 20-20-408-026-0000 20-17-211-012-0000 20-17-308-001-0000 20-17-417-022-0000 20-17-308-001-00000 20-17-409-026-00000 20-17-409-026-00000 | 5959 S RACINE AVE 1009 W 59TH ST 6207 S MARSHFIELD AVE 1345 W 59TH ST 1517 W 59TH ST 2006 W 68TH PL 5832 S CARPENTER ST 6321 S MARSHFIELD AVE 6816 S MAY ST 6315 C CARPENTER ST 6149 S MAY ST 6001 S ASHLAND AVE 1152 W 6157 ST 6018 S ABERDEEN ST | Owned by City | B3-1 RS-3 RS-3 B3-1 RS-2 RS-3 RS-3 RS-3 RS-3 RS-3 RS-3 RS-3 RS-3 | 16 ENGLEWOOD 16 WEST ENGLEWOOD 16 WEST ENGLEWOOD 16 WEST ENGLEWOOD 16 WEST ENGLEWOOD 16 ENGLEWOOD | Unverified - Partially Verified - Partially Verified - Unverified - Un | |
| 20-17-400-028-0000 20-17-403-005-0000 20-18-431-003-0000 20-17-304-005-0000 20-17-301-004-0000 20-19-316-042-0000 20-19-207-004-0000 20-20-408-026-0000 20-17-211-012-0000 20-17-417-022-0000 20-17-417-022-0000 20-17-419-0000 20-17-409-0000 20-17-409-0000 20-17-409-0000 20-17-409-0000 20-17-409-0000 20-17-409-0000 20-17-100-011-0000 | 5959 S RACINE AVE 1009 W 59TH ST 6207 S MARSHFIELD AVE 1345 W 59TH ST 1517 W 59TH ST 1517 W 59TH ST 2006 W 68TH PL 5832 S CARPENTER ST 6321 S MARSHFIELD AVE 6816 S MAY ST 5631 S CARPENTER ST 6149 S MAY ST 6001 S ASHLAND AVE 1152 W 615T ST 6018 S ABERDEEN ST 6435 S HOYNE AVE 5121 S JUSTINE ST 5539 S ASHLAND AVE | Owned by City | B3-1 R5-3 R5-3 B3-1 R5-2 R5-3 R5-3 R5-3 R5-3 R5-3 R5-3 R5-3 R5-3 | 16 ENGLEWOOD 16 WEST ENGLEWOOD 16 WEST ENGLEWOOD 16 WEST ENGLEWOOD 16 WEST ENGLEWOOD 16 NEW CITY 16 WEST ENGLEWOOD | Unverified - Partially Verified - Partially Verified - Unverified - Partially Verified - Partia | |
| 20-17-400-028-0000 20-17-403-005-0000 20-18-431-003-0000 20-17-304-005-0000 20-17-301-004-0000 20-17-301-004-0000 20-19-316-042-0000 20-19-207-004-0000 20-19-207-004-0000 20-17-211-012-0000 20-17-417-022-0000 20-17-408-026-0000 20-17-408-0000 20-17-408-0000 20-17-409-026-0000 20-19-113-013-0000 20-08-301-014-0000 20-19-113-013-0000 20-19-113-013-0000 20-19-113-013-0000 20-19-113-013-0000 20-19-113-013-0000 20-19-113-013-0000 | 5959 S RACINE AVE 1009 W 59TH ST 6207 S MARSHFIELD AVE 1345 W 59TH ST 1517 W 59TH ST 1517 W 59TH ST 2006 W 68TH PL 5832 S CARPENTER ST 6321 S MARSHFIELD AVE 6816 S MAY ST 5631 S CARPENTER ST 6149 S MAY ST 6001 S ASHLAND AVE 1152 W 61ST ST 6018 S ABERDEEN ST 6435 S HOYNE AVE 5121 S JUSTINE ST 5539 S ASHLAND AVE 6608 S DAMEN AVE | Owned by City | B3-1 RS-3 RS-3 B3-1 RS-2 RS-3 RS-3 RS-3 RS-3 C1-2 RS-3 RS-3 RS-3 RS-3 RS-3 RS-3 | 16 ENGLEWOOD 16 WEST ENGLEWOOD 16 WEST ENGLEWOOD 16 WEST ENGLEWOOD 16 WEST ENGLEWOOD 16 WEST ENGLEWOOD 16 WEST ENGLEWOOD 16 WEST ENGLEWOOD 16 ENGLEWOOD 16 ENGLEWOOD 16 ENGLEWOOD 16 ENGLEWOOD 16 WEST ENGLEWOOD | Unverified - Partially Verified - Partially Verified - Unverified - | |
| 20-17-400-028-0000 20-17-403-005-0000 20-18-431-003-0000 20-17-304-005-0000 20-17-301-004-0000 20-17-301-004-0000 20-17-226-027-0000 20-19-207-004-0000 20-17-211-012-0000 20-17-417-022-0000 20-17-408-001-0000 20-17-408-010-0000 20-17-408-010-0000 20-17-100-011-0000 20-17-100-011-0000 20-17-100-011-0000 20-17-100-011-0000 20-19-113-012-05-0000 20-19-113-012-05-0000 20-19-12-025-0000 20-19-12-025-0000 | 5959 S RACINE AVE 1009 W 59TH ST 6207 S MARSHFIELD AVE 1345 W 59TH ST 1517 W 59TH ST 1517 W 59TH ST 2006 W 68TH PL 5832 S CARPENTER ST 6321 S MARSHFIELD AVE 6816 S MAY ST 5631 S CARPENTER ST 6149 S MAY ST 6001 S ASHLAND AVE 1152 W 61ST ST 6018 S ABRODEN ST 6435 S HOYNE AVE 5121 S JUSTINE ST 5539 S ASHLAND AVE 5302 S ASHLAND AVE | Owned by City | B3-1 R5-3 B3-1 R5-2 R5-3 R5-3 R5-3 R5-3 C1-2 R5-3 R5-3 R5-3 R5-3 R5-3 R5-3 R5-3 R5-3 | 16 ENGLEWOOD 16 WEST ENGLEWOOD 16 WEST ENGLEWOOD 16 ENGLEWOOD 16 ENGLEWOOD 16 ENGLEWOOD 16 WEST ENGLEWOOD 16 WEST ERGLEWOOD 16 NEW CITY 16 WEST ENGLEWOOD 16 MEST ENGLEWOOD 16 NEST ENGLEWOOD 16 NEST ENGLEWOOD 16 NEST ENGLEWOOD 16 NEST ENGLEWOOD 16 MEST ENGLEWOOD 16 WEST ENGLEWOOD 16 NEST ENGLEWOOD | Unverified - Partially Verified - Partially Verified - Unverified - Un | |
| 20-17-400-028-0000 20-17-403-005-0000 20-17-403-005-0000 20-17-304-005-0000 20-17-301-004-0000 20-19-316-042-0000 20-19-316-042-0000 20-19-207-004-0000 20-19-207-004-0000 20-17-211-012-0000 20-17-410-702-0000 20-17-408-0000 20-17-408-0000 20-19-113-013-0000 20-19-113-013-0000 20-19-113-013-0000 20-19-113-013-0000 20-19-113-013-0000 20-19-129-025-0000 20-17-423-026-0000 20-17-222-023-0000 | 5959 S RACINE AVE 1009 W 59TH ST 1345 W 59TH ST 1517 W 59TH ST 2006 W 68TH PL 5832 S CARPENTER ST 6321 S MARSHFIELD AVE 6816 S MAY ST 5631 S CARPENTER ST 6315 S CARPENTER ST 6315 S CARPENTER ST 6319 S MAY ST 6001 S ASHLAND AVE 1152 W 61ST ST 60018 S ABENDEEN ST 6435 S HOYNE AVE 5121 S JUSTINE ST 5539 S ASHLAND AVE 6608 S DAMEN AVE 5302 S ASHLAND AVE 5714 S GREEN ST | Owned by City | B3-1 R5-3 B3-1 R5-2 R5-3 R5-3 R5-3 R5-3 R5-3 R5-3 R5-3 R5-3 | 16 ENGLEWOOD 16 WEST ENGLEWOOD 16 WEST ENGLEWOOD 16 WEST ENGLEWOOD 16 NEW CITY 16 WEST ENGLEWOOD 16 NEW CITY 16 ENGLEWOOD 16 NEW CITY 16 ENGLEWOOD | Unverified - Partially Verified - Partially Verified - Unverified - Un | |
| 20-17-400-028-0000 20-17-403-005-0000 20-17-403-005-0000 20-17-304-005-0000 20-17-304-005-0000 20-17-304-0000 20-17-226-027-0000 20-17-226-027-0000 20-17-211-012-0000 20-17-211-012-0000 20-17-417-022-0000 20-17-408-026-0000 20-17-408-0000 20-17-408-0000 20-17-409-026-0000 20-17-100-011-0000 20-17-100-011-0000 20-17-100-011-0000 20-17-212-02000 20-17-212-020000 20-17-100-011-0000 | 5959 S RACINE AVE 1009 W 59TH ST 6207 S MARSHFIELD AVE 1345 W 59TH ST 1517 W 59TH ST 1517 W 59TH ST 2006 W 68TH PL 5832 S CARPENTER ST 6321 S MARSHFIELD AVE 6816 S MAY ST 5631 S CARPENTER ST 6149 S MAY ST 6001 S ASHLAND AVE 1152 W 61ST ST 6018 S ABERDEEN ST 6435 S HOYNE AVE 5121 S JUSTINE ST 5539 S ASHLAND AVE 5302 S ASHLAND AVE | Owned by City | B3-1 RS-3 B3-1 RS-2 RS-3 RS-3 RS-3 RS-3 RS-3 RS-3 RS-3 RS-3 | 16 ENGLEWOOD 16 WEST ENGLEWOOD 16 WEST ENGLEWOOD 16 NEW CITY 16 ENGLEWOOD 16 NEW CITY 16 ENGLEWOOD 16 ENGLEWOOD 16 ENGLEWOOD 16 ENGLEWOOD 16 ENGLEWOOD | Unverified - Partially Verified - Partially Verified - Unverified - Un | |
| 20-17-400-028-0000 20-17-403-005-0000 20-18-431-003-0000 20-17-304-005-0000 20-17-301-004-0000 20-17-301-004-0000 20-17-226-027-0000 20-19-207-004-0000 20-17-211-012-0000 20-17-417-022-0000 20-17-417-022-0000 20-17-408-001-0000 20-17-408-01-0000 20-17-408-01-0000 20-17-408-01-0000 20-17-100-011-0000 20-17-100-011-0000 20-17-122-023-0000 20-17-222-023-0000 20-17-222-023-0000 20-10-11-0000 20-19-1129-014-0000 20-19-129-014-0000 | 5959 S RACINE AVE 1009 W 59TH ST 1345 W 59TH ST 1517 W 59TH ST 2006 W 68TH PL 5832 S CARPENTER ST 6321 S MARSHFIELD AVE 6816 S MAY ST 5631 S CARPENTER ST 6315 S CARPENTER ST 6315 S CARPENTER ST 6319 S MAY ST 6001 S ASHLAND AVE 1152 W 61ST ST 60018 S ABENDEEN ST 6435 S HOYNE AVE 5121 S JUSTINE ST 5539 S ASHLAND AVE 6608 S DAMEN AVE 5302 S ASHLAND AVE 5714 S GREEN ST | Owned by City | B3-1 R5-3 B3-1 R5-2 R5-3 R5-3 R5-3 R5-3 R5-3 R5-3 R5-3 R5-3 | 16 ENGLEWOOD 16 WEST ENGLEWOOD 16 WEST ENGLEWOOD 16 WEST ENGLEWOOD 16 NEW CITY 16 WEST ENGLEWOOD 16 NEW CITY 16 ENGLEWOOD 16 NEW CITY 16 ENGLEWOOD | Unverified - Partially Verified - Partially Verified - Unverified - Un | |
| 20-17-400-028-0000 20-17-403-005-0000 20-17-403-005-0000 20-17-304-005-0000 20-17-304-005-0000 20-17-304-0000 20-17-226-027-0000 20-17-226-027-0000 20-17-211-012-0000 20-17-211-012-0000 20-17-417-022-0000 20-17-408-026-0000 20-17-408-0000 20-17-408-0000 20-17-409-026-0000 20-17-100-011-0000 20-17-100-011-0000 20-17-100-011-0000 20-17-212-02000 20-17-212-020000 20-17-100-011-0000 | 5959 S RACINE AVE 1009 W 59TH ST 6207 S MARSHFIELD AVE 1345 W 59TH ST 1517 W 59TH ST 1517 W 59TH ST 2006 W 68TH PL 5832 S CARPENTER ST 6321 S MARSHFIELD AVE 6816 S MAY ST 5631 S CARPENTER ST 6149 S MAY ST 6001 S ASHLAND AVE 1152 W 61ST ST 6018 S ABRODEN ST 643S H ORNOW AVE 5121 S JUSTINE ST 5539 S ASHLAND AVE 5302 S ASHLAND AVE 5302 S ASHLAND AVE 5314 S GREEN ST 1036 W 69TH ST 6638 S DAMEN AVE 5714 S GREEN ST | Owned by City | B3-1 RS-3 B3-1 RS-2 RS-3 RS-3 RS-3 RS-3 RS-3 RS-3 RS-3 RS-3 | 16 ENGLEWOOD 16 WEST ENGLEWOOD 16 ENGLEWOOD 16 ENGLEWOOD 16 ENGLEWOOD 16 ENGLEWOOD 16 ENGLEWOOD 16 WEST ENGLEWOOD 16 WEST ENGLEWOOD 16 ENGLEWOOD 16 ENGLEWOOD 16 WEST ENGLEWOOD 16 WEST ENGLEWOOD 16 NEST ENGLEWOOD 16 NEST ENGLEWOOD 16 NEST ENGLEWOOD 16 WEST ENGLEWOOD 16 NEST ENGLEWOOD 16 NEST ENGLEWOOD 16 NEST ENGLEWOOD 16 NEST ENGLEWOOD 16 ENGLEWOOD 16 ENGLEWOOD 16 ENGLEWOOD 16 ENGLEWOOD 16 WEST ENGLEWOOD | Unverified - Partially Verified - Partially Verified - Unverified - Un | |
| 20-17-400-028-0000 20-17-403-005-0000 20-18-431-003-0000 20-17-304-005-0000 20-17-301-004-0000 20-17-301-004-0000 20-17-226-027-0000 20-19-207-004-0000 20-17-226-027-0000 20-17-417-022-0000 20-17-417-022-0000 20-17-408-001-0000 20-17-408-01-0000 20-17-408-01-0000 20-17-100-011-0000 20-17-100-011-0000 20-17-222-023-0000 20-17-222-023-0000 20-17-212-014-0000 20-17-121-001-0000 20-17-11-001-0000 20-17-11-001-0000 20-17-11-001-0000 20-17-11-001-0000 20-17-11-001-0000 | 5959 S RACINE AVE 1009 W 59TH ST 1517 W 59TH ST 1517 W 59TH ST 2006 W 68TH PI 5832 S CARPENTER ST 6321 S MARSHFIELD AVE 6816 S MAY ST 5631 S CARPENTER ST 6631 S CARPENTER ST 6631 S CARPENTER ST 66149 S MAY ST 6001 S ASHLAND AVE 1152 W 61ST ST 60018 S ABENDEEN ST 6435 S HOYNE AVE 5121 S JUSTINE ST 5539 S ASHLAND AVE 6508 S DAMEN AVE 5714 S GREEN ST 1036 W 69TH ST 1036 W 69TH ST 1036 W 69TH ST 1036 W 69TH ST 1036 S GREEN ST 1036 W 69TH ST 1036 S SEELEY AVE 6001 S CARPENTER ST | Owned by City | B3-1 RS-3 B3-1 RS-2 RS-3 RS-3 RS-3 RS-3 RS-3 RS-3 RS-3 RS-3 | 16 ENGLEWOOD 16 WEST ENGLEWOOD 16 WEST ENGLEWOOD 16 WEST ENGLEWOOD 16 NEW CITY 16 WEST ENGLEWOOD 16 NEW CITY 16 ENGLEWOOD 16 WEST ENGLEWOOD 16 ENGLEWOOD 16 ENGLEWOOD | Unverified - Partially Verified - Partially Verified - Unverified - Un | |
| 20-17-400-028-0000 20-17-403-005-0000 20-17-403-005-0000 20-17-304-005-0000 20-17-304-005-0000 20-17-304-005-0000 20-17-226-027-0000 20-17-226-027-0000 20-17-211-012-0000 20-17-211-012-0000 20-17-408-0000 20-17-408-0000 20-17-408-0000 20-17-408-0000 20-17-408-0000 20-17-408-0000 20-19-113-013-0000 20-08-301-014-0000 20-19-129-015-0000 20-19-129-015-0000 20-19-129-015-0000 20-19-129-015-0000 20-19-129-015-0000 20-19-129-015-0000 20-19-129-015-0000 20-19-129-015-0000 20-17-108-0000 20-17-110-0000 20-17-110-0000 20-17-112-019-0000 20-17-122-019-0000 20-17-122-019-0000 20-17-122-019-0000 20-17-122-019-0000 20-17-122-019-0000 20-17-120-018-03000 20-17-132-019-0000 | 5959 S RACINE AVE 1009 W 59TH ST 16207 S MARSHFIELD AVE 1345 W 59TH ST 1517 W 59TH ST 2006 W 68TH PI 5832 S CARPENTER ST 6321 S MARSHFIELD AVE 6816 S MAY ST 6631 S CARPENTER ST 6631 S CARPENTER ST 6619 S ASHLAND AVE 1152 W 61ST ST 6001 S ASHLAND AVE 1152 W 61ST ST 60318 S ABENDEN ST 6435 S HOYNE AVE 5121 S JUSTINE ST 5392 S ASHLAND AVE 5302 S ASHLAND AVE 6508 S DAMEN AVE 5302 S ASHLAND AVE 6608 S DAMEN AVE 6608 S CARPENTER ST 1036 W 69TH ST 6635 S SEELEY AVE 6601 S CARPENTER ST 6729 S RACINE AVE 5749 S THROOP ST 6632 S JISTINE ST | Owned by City | B3-1 RS-3 RS-3 RS-3 RS-3 RS-3 RS-3 RS-3 RS-3 | 16 ENGLEWOOD 16 WEST ENGLEWOOD 16 MEST ENGLEWOOD 16 NEW CITY 16 WEST ENGLEWOOD 16 NEW CITY 16 ENGLEWOOD 16 WEST ENGLEWOOD | Unverified - Partially Verified - Partially Verified - Unverified - Un | |
| 20-17-400-028-0000 20-17-403-005-0000 20-18-431-003-0000 20-17-304-005-0000 20-17-301-004-0000 20-17-301-004-0000 20-17-226-027-0000 20-17-226-027-0000 20-17-211-012-0000 20-17-411-012-0000 20-17-417-022-0000 20-17-408-026-0000 20-17-408-026-0000 20-17-1308-001-0000 20-17-1308-001-0000 20-17-100-011-0000 20-17-100-011-0000 20-17-100-011-0000 20-17-100-011-0000 20-17-121-010-0000 20-17-121-010-0000 20-17-121-010-0000 20-17-121-010-0000 20-17-121-010-0000 20-17-121-010-0000 20-17-122-019-0000 20-17-122-019-0000 20-17-122-019-00000 20-17-1308-032-0000 20-17-1308-032-00000 20-17-1308-032-00000 20-17-1308-032-00000 20-17-1308-032-00000 | 5959 S RACINE AVE 1009 W 59TH ST 6207 S MARSHFIELD AVE 1345 W 59TH ST 1517 W 59TH ST 1517 W 59TH ST 2006 W 68TH PL 5832 S CARPENTER ST 6321 S MARSHFIELD AVE 6816 S MAY ST 5631 S CARPENTER ST 6149 S MAY ST 6001 S ASHLAND AVE 1152 W 61ST ST 6018 S ABERDEEN ST 6435 S HOYNE AVE 5121 S JUSTINE ST 5393 S ASHLAND AVE 5121 S JUSTINE ST 5302 S ASHLAND AVE 5302 S ASHLAND AVE 51036 W 69TH ST 6635 S SEELEY AVE 6601 S CARPENTER ST 6729 S RACINE AVE 5749 S THROOP ST 6729 S RACINE AVE 5749 S THROOP ST 6032 S JUSTINE ST 6838 S JUSTINE ST | Owned by City | B3-1 RS-3 B3-1 RS-2 RS-3 RS-3 RS-3 RS-3 RS-3 RS-3 RS-3 RS-3 | 16 ENGLEWOOD 16 WEST ENGLEWOOD 16 NEW CITY 16 WEST ENGLEWOOD 16 NEW CITY 16 ENGLEWOOD 16 NEW CITY 16 ENGLEWOOD 16 WEST ENGLEWOOD 16 ENGLEWOOD 16 WEST ENGLEWOOD 16 ENGLEWOOD 16 WEST ENGLEWOOD 16 WEST ENGLEWOOD 16 WEST ENGLEWOOD 16 ENGLEWOOD 16 WEST ENGLEWOOD | Unverified - Partially Verified - Partially Verified - Unverified - Un | |
| 20-17-400-028-0000 20-17-403-005-0000 20-18-431-003-0000 20-17-304-005-0000 20-17-301-004-0000 20-17-301-004-0000 20-17-226-027-0000 20-19-207-004-0000 20-17-226-027-0000 20-17-417-022-0000 20-17-417-022-0000 20-17-408-001-0000 20-17-408-01-0000 20-17-408-01-0000 20-17-408-01-0000 20-17-100-011-0000 20-17-100-011-0000 20-17-222-023-0000 20-07-423-026-0000 20-17-222-023-0000 20-17-100-011-0000 20-17-100-011-0000 20-17-100-010-0000 20-17-100-010-0000 20-17-100-010-0000 20-17-100-010-0000 20-17-100-010-0000 20-17-100-010-0000 20-17-100-010-0000 20-17-122-019-0000 20-17-122-019-0000 20-17-122-019-0000 20-17-122-038-030-00000 20-17-122-038-030-00000 20-17-122-6031-0000 | 5959 S RACINE AVE 1009 W 59TH ST 6207 S MARSHFIELD AVE 1345 W 59TH ST 1517 W 59TH ST 1517 W 59TH ST 15206 W 68TH PL 5832 S CARPENTER ST 6321 S MARSHFIELD AVE 6816 S MAY ST 5631 S CARPENTER ST 6149 S MAY ST 6001 S ASHLAND AVE 1152 W 61ST ST 6018 S ABERDEEN ST 6435 S HOYNE AVE 5121 S JUSTINE ST 5539 S ASHLAND AVE 5302 S ASHLAND AVE 5302 S ASHLAND AVE 6088 S DAMEN AVE 5302 S ASHLAND AVE 6088 S DAMEN AVE 5714 S GREEN ST 1036 W 69TH ST 6635 S SEELEY AVE 6001 S CARPENTER ST 6729 S RACINE AVE 5749 S THROOP ST 6032 S JUSTINE ST 6838 S JUSTINE ST 5838 S JUSTINE ST 5838 S JUSTINE ST | Owned by City | B3-1 RS-3 B3-1 RS-2 RS-3 RS-3 RS-3 RS-3 RS-3 RS-3 RS-3 RS-3 | 16 ENGLEWOOD 16 WEST ENGLEWOOD 16 WEST ENGLEWOOD 16 WEST ENGLEWOOD 16 ENGLEWOOD 16 WEST ENGLEWOOD 16 NEW CITY 16 WEST ENGLEWOOD 16 NEST ENGLEWOOD 16 WEST ENGLEWOOD 16 ENGLEWOOD | Unverified - Partially Verified - Partially Verified - Unverified - Un | |
| 20-17-400-028-0000 20-17-403-005-0000 20-17-403-005-0000 20-17-304-005-0000 20-17-304-005-0000 20-17-304-005-0000 20-17-226-027-0000 20-17-226-027-0000 20-17-211-012-0000 20-17-211-012-0000 20-17-408-0000 20-17-408-0000 20-17-408-0000 20-17-408-0000 20-17-408-0000 20-17-408-0000 20-19-113-013-0000 20-08-301-014-0000 20-19-129-015-0000 20-17-109-0000 20-17-109-0000 20-17-109-0000 20-17-109-0000 20-17-109-0000 20-17-109-0000 20-17-109-0000 20-17-109-0000 20-17-109-0000 20-17-109-0000 20-17-122-013-0000 20-17-122-013-0000 20-17-122-013-0000 20-17-122-013-0000 20-17-122-013-0000 20-17-122-013-0000 20-17-122-013-0000 20-17-122-013-0000 20-17-122-013-0000 20-17-122-013-0000 20-17-122-013-0000 20-17-122-013-0000 20-17-225-027-0000 | 5959 S RACINE AVE 1009 W 59TH ST 1517 W 59TH ST 1517 W 59TH ST 2006 W 68TH PI 5832 S CARPENTER ST 6321 S MARSHFIELD AVE 6816 S MAY ST 6321 S MARSHFIELD AVE 6816 S MAY ST 6001 S ASHLAND AVE 1152 W 61ST ST 6001 S ASHLAND AVE 1152 W 61ST ST 6018 S ABENDEN ST 6435 S HOYNE AVE 5121 S JUSTINE ST 5392 S ASHLAND AVE 5121 S JUSTINE ST 5302 S ASHLAND AVE 6608 S DAMEN AVE 5302 S ASHLAND AVE 5302 S ASHLAND AVE 5302 S ASHLAND AVE 5714 S GREEN ST 1036 W 69TH ST 6635 S SEELEY AVE 6001 S CARPENTER ST 6729 S RACINE AVE 5749 S THROOP ST 6632 S JUSTINE ST 6838 S JUSTINE ST | Owned by City | B3-1 RS-3 B3-1 RS-2 RS-3 RS-3 RS-3 RS-3 RS-3 RS-3 RS-3 RS-3 | 16 ENGLEWOOD 16 WEST ENGLEWOOD 16 NEW CITY 16 WEST ENGLEWOOD 16 NEW CITY 16 ENGLEWOOD 16 NEW CITY 16 ENGLEWOOD 16 WEST ENGLEWOOD 16 ENGLEWOOD 16 WEST ENGLEWOOD 16 ENGLEWOOD 16 WEST ENGLEWOOD 16 WEST ENGLEWOOD 16 WEST ENGLEWOOD 16 ENGLEWOOD 16 WEST ENGLEWOOD | Unverified - Partially Verified - Partially Verified - Unverified - Partially Verified | |
| 20-17-400-028-0000 20-17-403-005-0000 20-18-431-003-0000 20-17-304-005-0000 20-17-301-004-0000 20-17-301-004-0000 20-17-226-027-0000 20-19-207-004-0000 20-17-226-027-0000 20-17-417-022-0000 20-17-417-022-0000 20-17-408-001-0000 20-17-408-01-0000 20-17-408-01-0000 20-17-408-01-0000 20-17-100-011-0000 20-17-100-011-0000 20-17-222-023-0000 20-07-423-026-0000 20-17-222-023-0000 20-17-100-011-0000 20-17-100-011-0000 20-17-100-010-0000 20-17-100-010-0000 20-17-100-010-0000 20-17-100-010-0000 20-17-100-010-0000 20-17-100-010-0000 20-17-100-010-0000 20-17-122-019-0000 20-17-122-019-0000 20-17-122-019-0000 20-17-122-038-030-00000 20-17-122-038-030-00000 20-17-122-6031-0000 | 5959 S RACINE AVE 1009 W 59TH ST 6207 S MARSHFIELD AVE 1345 W 59TH ST 1517 W 59TH ST 1517 W 59TH ST 15206 W 68TH PL 5832 S CARPENTER ST 6321 S MARSHFIELD AVE 6816 S MAY ST 5631 S CARPENTER ST 6149 S MAY ST 6001 S ASHLAND AVE 1152 W 61ST ST 6018 S ABERDEEN ST 6435 S HOYNE AVE 5121 S JUSTINE ST 5539 S ASHLAND AVE 5302 S ASHLAND AVE 5302 S ASHLAND AVE 6088 S DAMEN AVE 5302 S ASHLAND AVE 6088 S DAMEN AVE 5714 S GREEN ST 1036 W 69TH ST 6635 S SEELEY AVE 6001 S CARPENTER ST 6729 S RACINE AVE 5749 S THROOP ST 6032 S JUSTINE ST 6838 S JUSTINE ST 5838 S JUSTINE ST 5838 S JUSTINE ST | Owned by City | B3-1 RS-3 RS-3 RS-3 RS-3 RS-3 RS-3 RS-3 RS-3 | 16 ENGLEWOOD 16 WEST ENGLEWOOD 16 WEST ENGLEWOOD 16 WEST ENGLEWOOD 16 WEST ENGLEWOOD 16 WEST ENGLEWOOD 16 WEST ENGLEWOOD 16 ENGLEWOOD 16 WEST ENGLEWOOD 16 ENGLEWOOD 16 WEST ENGLEWOOD 16 ENGLEWOOD | Unverified - Partially Verified - Partially Verified - Unverified - Un | |
| 20-17-400-028-0000 20-17-403-005-0000 20-18-431-003-0000 20-17-304-005-0000 20-17-304-005-0000 20-17-301-004-0000 20-17-216-027-0000 20-17-226-027-0000 20-17-211-012-0000 20-17-411-012-0000 20-17-417-022-0000 20-17-408-026-0000 20-17-408-026-0000 20-17-409-026-0000 20-17-409-026-0000 20-17-100-011-0000 20-19-113-013-0000 20-08-301-014-0000 20-17-100-011-0000 20-17-122-019-0000 20-17-122-019-0000 20-17-122-019-0000 20-17-122-019-0000 20-17-122-019-0000 20-17-122-019-0000 20-17-122-019-0000 20-17-122-019-0000 20-17-226-031-0000 20-17-225-027-0000 20-17-225-027-0000 20-17-225-027-0000 20-17-225-027-0000 20-17-225-027-0000 20-17-225-027-0000 20-17-225-027-0000 20-17-225-027-0000 20-17-225-027-0000 | 5959 S RACINE AVE 1009 W 59TH ST 6207 S MARSHFIELD AVE 1345 W 59TH ST 1517 W 59TH ST 1517 W 59TH ST 2006 W 68TH PL 5832 S CARPENTER ST 6321 S MARSHFIELD AVE 6816 S MAY ST 5631 S CARPENTER ST 6149 S MAY ST 6618 S CARPENTER ST 6149 S MAY ST 6018 S ABENDEEN ST 6435 S HOYNE AVE 5121 S JUSTINE ST 5539 S ASHLAND AVE 5121 S JUSTINE ST 5392 S ASHLAND AVE 6302 S ASHLAND AVE 6302 S ASHLAND AVE 5302 S ASHLAND AVE 5302 S ASHLAND AVE 5749 S THROOP ST 6635 S SEELEY AVE 6001 S CARPENTER ST 6729 S RACINE AVE 5749 S THROOP ST 6032 S JUSTINE ST 6838 S JUSTINE ST 5842 S CARPENTER ST 1110 W 59TH ST 5534 S ABERDEEN ST | Owned by City | B3-1 RS-3 B3-1 RS-3 RS-3 RS-3 RS-3 RS-3 RS-3 RS-3 RS-3 | 16 ENGLEWOOD 16 WEST ENGLEWOOD 16 MEST ENGLEWOOD 16 NEW CITY 16 WEST ENGLEWOOD 16 NEW CITY 16 ENGLEWOOD 16 MEST ENGLEWOOD 16 WEST ENGLEWOOD 16 ENGLEWOOD | Unverified - Partially Verified - Partially Verified - Unverified - Partially Verified | |
| 20-17-400-028-0000 20-17-403-005-0000 20-18-431-003-0000 20-17-304-005-0000 20-17-304-005-0000 20-17-301-004-0000 20-17-301-004-0000 20-17-226-027-0000 20-17-226-027-0000 20-17-211-012-0000 20-17-417-022-0000 20-17-417-022-0000 20-17-408-026-0000 20-17-408-026-0000 20-17-409-026-0000 20-17-100-011-0000 20-19-113-013-0000 20-08-301-014-0000 20-17-100-011-0000 20-17-122-012-0000 20-17-122-012-0000 20-17-122-010-0000 20-17-122-010-0000 20-17-122-010-0000 20-17-122-010-0000 20-17-122-010-0000 20-17-122-010-0000 20-17-122-010-0000 20-17-122-010-0000 20-17-122-010-0000 20-17-210-028-0000 20-17-114-002-0000 20-17-114-002-0000 20-17-114-002-0000 20-17-114-00000 20-17-114-00000 20-17-114-00000 20-17-114-00000 20-17-114-00000 20-17-114-00000 20-17-114-00000 20-17-114-00000 20-17-114-00000 20-17-114-00000 20-17-114-000000 20-17-114-000000 20-17-114-000000 20-17-114-0000000 20-17-114-0000000000000000000000000000000 | 5959 S RACINE AVE 1009 W 59TH ST 6207 S MARSHFIELD AVE 1345 W 59TH ST 1517 W 59TH ST 1517 W 59TH ST 2006 W 68TH PL 5832 S CARPENTER ST 6321 S MARSHFIELD AVE 6816 S MAY ST 5631 S CARPENTER ST 6149 S MAY ST 5631 S CARPENTER ST 6149 S MAY ST 6001 S ASHLAND AVE 1152 W 61ST ST 6018 S ABERDEEN ST 6435 S HOYNE AVE 5121 S JUSTINE ST 5539 S ASHLAND AVE 5121 S JUSTINE ST 5539 S ASHLAND AVE 6008 S DAMEN AVE 5302 S ASHLAND AVE 5008 S ASHLAND AVE 5749 S THROOP ST 6633 S SEELEY AVE 6001 S CARPENTER ST 6729 S RACINE AVE 5749 S THROOP ST 6838 S JUSTINE ST 5842 S CARPENTER ST 1100 W 59TH ST 5842 S CARPENTER ST 1110 W 59TH ST 5633 S THROOP ST | Owned by City | B3-1 RS-3 B3-1 RS-3 RS-3 RS-3 RS-3 RS-3 RS-3 RS-3 RS-3 | 16 ENGLEWOOD 16 WEST ENGLEWOOD 16 WEST ENGLEWOOD 16 MEST ENGLEWOOD 16 MEST ENGLEWOOD 16 WEST ENGLEWOOD 16 WEST ENGLEWOOD 16 WEST ENGLEWOOD 16 WEST ENGLEWOOD 16 WEST ENGLEWOOD 16 ENGLEWOOD 16 WEST ENGLEWOOD | Unverified - Partially Verified - Partially Verified - Unverified - Partially Verified - P | |
| 20-17-400-028-0000 20-17-403-005-0000 20-17-304-005-0000 20-17-301-004-0000 20-17-301-004-0000 20-17-301-004-0000 20-19-301-6042-0000 20-19-307-004-0000 20-19-207-004-0000 20-19-207-004-0000 20-17-211-012-0000 20-17-410-702-0000 20-17-408-0000 20-19-13-0000 20-19-13-010-0000 20-19-13-010-0000 20-19-19-0000 20-19-19-0000 20-19-19-0000 20-19-19-0000 20-19-19-0000 20-19-19-0000 20-17-212-010-0000 20-17-212-010-0000 20-17-212-010-0000 20-17-212-010-0000 20-17-212-010-0000 20-17-212-010-0000 20-17-212-010-0000 20-17-212-010-0000 20-17-212-010-0000 20-17-212-010-0000 20-17-213-0000 20-17-214-0000 20-17-214-0000 20-17-304-004-0000 20-17-304-004-0000 20-17-304-004-0000 20-17-304-004-0000 20-17-304-004-0000 20-17-304-004-0000 20-17-304-004-0000 20-17-304-004-0000 20-17-304-004-0000 20-17-304-004-0000 20-17-304-004-0000 | 5959 S RACINE AVE 1009 W 59TH ST 1517 W 59TH ST 1517 W 59TH ST 2006 W 68TH PL 5832 S CARPENTER ST 6321 S MARSHFIELD AVE 6816 S MAY ST 5631 S CARPENTER ST 6315 S MARSHFIELD AVE 6816 S MAY ST 6001 S ASHLAND AVE 1152 W 61ST ST 6001 S ASHLAND AVE 1152 W 61ST ST 6001 S ASHLAND AVE 1152 W 61ST ST 6031 S ABRODEN ST 6435 S HOYNE AVE 5121 S JUSTINE ST 5539 S ASHLAND AVE 5121 S JUSTINE ST 5302 S ASHLAND AVE 6608 S DAMEN AVE 5714 S GREEN ST 1036 W 69TH ST 6635 S SELELY AVE 6001 S CARPENTER ST 6729 S RACINE AVE 5749 S THROOP ST 6838 S JUSTINE ST 5842 S CARPENTER ST 1110 W 59TH ST 5534 S ABERDEEN ST 5534 S ABERDEEN ST 5535 S THROOP ST 1349 W 59TH ST 1349 W 59TH ST 15400 W 59TH ST 15400 W 59TH ST 15400 S MAY ST 15909 W 51ST ST | Owned by City | B3-1 RS-3 B3-1 RS-2 RS-3 RS-3 RS-3 RS-3 RS-3 RS-3 RS-3 RS-3 | 16 ENGLEWOOD 16 WEST ENGLEWOOD 16 WEST ENGLEWOOD 16 WEST ENGLEWOOD 16 WEST ENGLEWOOD 16 WEST ENGLEWOOD 16 NEW CITY 16 WEST ENGLEWOOD 16 WEST ENGLEWOOD 16 WEST ENGLEWOOD 16 WEST ENGLEWOOD 16 ENGLEWOOD 16 WEST ENGLEWOOD 16 ENGLEWOOD 16 ENGLEWOOD 16 ENGLEWOOD 16 ENGLEWOOD 16 ENGLEWOOD | Unverified - Partially Verified - Partially Verified - Unverified - Un | |
| 20-17-400-028-0000 20-17-403-005-0000 20-17-304-005-0000 20-17-304-005-0000 20-17-304-005-0000 20-17-304-005-0000 20-17-206-027-0000 20-17-226-027-0000 20-17-211-012-0000 20-17-211-012-0000 20-17-408-026-0000 20-17-408-026-0000 20-17-408-026-0000 20-17-408-026-0000 20-17-408-026-0000 20-17-408-010-0000 20-19-113-013-0000 20-19-129-025-0000 20-17-100-011-0000 20-19-129-01-0000 20-17-100-010-0000 20-17-100-010-0000 20-17-100-010-0000 20-17-122-013-0000 20-17-122-013-0000 20-17-122-013-0000 20-17-122-013-0000 20-17-122-013-0000 20-17-125-027-0000 20-17-124-010-0000 20-17-124-010-0000 20-17-140-0000 20-17-140-0000 20-17-140-0000 20-17-140-0000 20-17-140-0000 20-17-140-0000 20-17-140-0000 20-17-140-0000 20-17-140-0000 20-17-140-0000 20-17-140-0000 20-17-140-00000 20-17-140-00000 20-17-140-00000 20-17-140-00000 20-10-00000000000000000000000000 | 5959 S RACINE AVE 1009 W 59TH ST 1517 W 59TH ST 1517 W 59TH ST 2006 W 68TH PI 5832 S CARPENTER ST 6321 S MARSHFIELD AVE 6816 S MAY ST 5631 S CARPENTER ST 6321 S MARSHFIELD AVE 6816 S MAY ST 5631 S CARPENTER ST 6149 S MAY ST 6001 S ASHLAND AVE 1152 W 61ST ST 6018 S ABERDEEN ST 6435 S HOYNE AVE 5121 S JUSTINE ST 5392 S ASHLAND AVE 5121 S JUSTINE ST 5392 S ASHLAND AVE 5302 S ASHLAND AVE 6608 S DAMEN AVE 5302 S ASHLAND AVE 5303 S SEELEY AVE 6603 S CARPENTER ST 6729 S RACINE AVE 5749 S THROOP ST 6838 S JUSTINE ST 6838 S JUSTINE ST 5842 S CARPENTER ST 1110 W 59TH ST 5534 S ABERDEEN ST 5533 S THROOP ST 1349 W 59TH ST 6240 S MAY ST 1509 W 51ST ST 1535 W 63RD ST | Owned by City | B3-1 RS-3 B3-1 RS-2 RS-3 RS-3 RS-3 RS-3 RS-3 RS-3 RS-3 RS-3 | 16 ENGLEWOOD 16 WEST ENGLEWOOD 16 WEST ENGLEWOOD 16 NEW CITY 16 WEST ENGLEWOOD 16 NEW CITY 16 ENGLEWOOD 16 NEW CITY 16 ENGLEWOOD 16 WEST ENGLEWOOD 16 WEST ENGLEWOOD 16 ENGLEWOOD 16 ENGLEWOOD 16 WEST ENGLEWOOD 16 WEST ENGLEWOOD 16 ENGLEWOOD 16 WEST ENGLEWOOD 16 ENGLEWOOD | Unverified - Partially Verified - | |
| 20-17-400-028-0000 20-17-403-005-0000 20-18-431-003-0000 20-17-304-005-0000 20-17-304-005-0000 20-17-301-004-0000 20-17-216-027-0000 20-17-226-027-0000 20-17-211-012-0000 20-17-417-022-0000 20-17-417-022-0000 20-17-408-026-0000 20-17-408-026-0000 20-17-409-026-0000 20-17-409-026-0000 20-17-100-011-0000 20-17-100-011-0000 20-17-100-011-0000 20-17-121-010-0000 20-17-121-010-0000 20-17-121-010-0000 20-17-122-010-0000 20-17-122-010-0000 20-17-122-010-0000 20-17-122-010-0000 20-17-122-010-0000 20-17-122-010-0000 20-17-122-010-0000 20-17-121-010-0000 20-17-121-010-0000 20-17-121-010-0000 20-17-121-010-0000 20-17-121-010-0000 20-17-121-010-0000 20-17-121-010-0000 20-17-121-010-0000 20-17-121-010-0000 20-17-114-012-0000 20-17-114-012-0000 20-17-114-012-0000 20-17-114-010-0000 20-17-114-010-0000 20-17-114-010-0000 20-17-114-010-0000 20-17-114-010-0000 20-17-114-010-0000 20-18-416-026-0000 | 5959 S RACINE AVE 1009 W 59TH ST 6207 S MARSHFIELD AVE 1345 W 59TH ST 1517 W 59TH ST 1517 W 59TH ST 2006 W 68TH PL 5832 S CARPENTER ST 6321 S MARSHFIELD AVE 6816 S MAY ST 5631 S CARPENTER ST 6149 S MAY ST 6018 S AGRENTER ST 6149 S MAY ST 6018 S ABERDEEN ST 6435 S HOYNE AVE 5121 S JUSTINE ST 5539 S ASHLAND AVE 5121 S JUSTINE ST 5539 S ASHLAND AVE 6001 S CARPENTER ST 6018 S ASHLAND AVE 5121 S JUSTINE ST 5539 S ASHLAND AVE 6001 S CARPENTER ST 1036 W 69TH ST 6635 S SEELEY AVE 6001 S CARPENTER ST 6729 S RACINE AVE 5749 S THROOP ST 6032 S JUSTINE ST 5842 S CARPENTER ST 1110 W 59TH ST 5534 S ABERDEEN ST 5633 S THROOP ST 5633 S THROOP ST 1139 W 59TH ST 5634 S ABERDEEN ST 5635 S THROOP ST 1509 W 51ST ST 1509 W 51ST ST 1509 W 51ST ST 1538 W 63RD ST 6108 S WINCHESTER AVE | Owned by City | B3-1 RS-3 B3-1 RS-3 RS-3 RS-3 RS-3 RS-3 RS-3 RS-3 RS-3 | 16 ENGLEWOOD 16 WEST ENGLEWOOD 16 WEST ENGLEWOOD 16 MEST ENGLEWOOD 16 MEST ENGLEWOOD 16 MEST ENGLEWOOD 16 WEST ENGLEWOOD 16 WEST ENGLEWOOD 16 ENGLEWOOD 16 ENGLEWOOD 16 ENGLEWOOD 16 ENGLEWOOD 16 ENGLEWOOD 16 WEST ENGLEWOOD 16 WEST ENGLEWOOD 16 WEST ENGLEWOOD 16 MEST ENGLEWOOD 16 ENGLEWOOD | Unverified - Partially Verified - | |
| 20-17-400-028-0000 20-17-403-005-0000 20-17-304-005-0000 20-17-304-005-0000 20-17-301-004-0000 20-17-301-004-0000 20-17-226-027-0000 20-17-226-027-0000 20-17-211-012-0000 20-17-211-012-0000 20-17-408-0000 20-17-408-0000 20-17-408-0000 20-17-408-0000 20-19-113-013-0000 20-19-113-013-0000 20-19-113-013-0000 20-19-113-013-0000 20-19-113-013-0000 20-19-113-013-0000 20-17-212-013-0000 20-17-212-013-0000 20-17-129-010-0000 20-17-129-010-0000 20-17-129-010-0000 20-17-111-0010-0000 20-17-111-0010-0000 20-17-111-0010-0000 20-17-111-0010-0000 20-17-111-0010-0000 20-17-111-0010-0000 20-17-111-0010-0000 20-17-111-0010-0000 20-17-111-0010-0000 20-17-111-0010-0000 20-17-111-0010-0000 20-17-111-0010-0000 20-17-111-0010-0000 20-17-111-0010-0000 20-17-111-0010-0000 20-17-111-0010-0000 20-17-111-0010-0000 20-17-114-002-0000 20-17-1424-030-0000 20-17-1424-030-0000 20-18-416-026-0000 20-18-416-026-00000 20-10-046-016-00000 | 5995 RACINE AVE 1009 W 59TH ST 1517 W 59TH ST 1518 ST 1518 ST 1519 S | Owned by City | B3-1 RS-3 B3-1 RS-2 RS-3 RS-3 RS-3 RS-3 RS-3 RS-3 RS-3 RS-3 | 16 ENGLEWOOD 16 WEST ENGLEWOOD 16 WEST ENGLEWOOD 16 WEST ENGLEWOOD 16 WEST ENGLEWOOD 16 WEST ENGLEWOOD 16 NEW CITY 16 WEST ENGLEWOOD 16 WEST ENGLEWOOD 16 WEST ENGLEWOOD 16 NEW CITY 16 WEST ENGLEWOOD 16 NEW CITY | Unverified - Partially Verified - Partially Verified - Unverified - Un | |
| 20-17-400-028-0000 20-17-403-005-0000 20-18-431-003-0000 20-17-304-005-0000 20-17-304-005-0000 20-17-301-004-0000 20-17-216-027-0000 20-17-226-027-0000 20-17-211-012-0000 20-17-417-022-0000 20-17-417-022-0000 20-17-408-026-0000 20-17-408-026-0000 20-17-409-026-0000 20-17-409-026-0000 20-17-100-011-0000 20-17-100-011-0000 20-17-100-011-0000 20-17-121-010-0000 20-17-121-010-0000 20-17-121-010-0000 20-17-122-010-0000 20-17-122-010-0000 20-17-122-010-0000 20-17-122-010-0000 20-17-122-010-0000 20-17-122-010-0000 20-17-122-010-0000 20-17-121-010-0000 20-17-121-010-0000 20-17-121-010-0000 20-17-121-010-0000 20-17-121-010-0000 20-17-121-010-0000 20-17-121-010-0000 20-17-121-010-0000 20-17-121-010-0000 20-17-114-012-0000 20-17-114-012-0000 20-17-114-012-0000 20-17-114-010-0000 20-17-114-010-0000 20-17-114-010-0000 20-17-114-010-0000 20-17-114-010-0000 20-17-114-010-0000 20-18-416-026-0000 | 5959 S RACINE AVE 1009 W 59TH ST 6207 S MARSHFIELD AVE 1345 W 59TH ST 1517 W 59TH ST 1517 W 59TH ST 2006 W 68TH PL 5832 S CARPENTER ST 6321 S MARSHFIELD AVE 6816 S MAY ST 5631 S CARPENTER ST 6149 S MAY ST 6001 S ASHLAND AVE 1152 W 61ST ST 6018 S ABERDEEN ST 6435 S HOYNE AVE 5121 S JUSTINE ST 5539 S ASHLAND AVE 5121 S JUSTINE ST 5539 S ASHLAND AVE 6001 S CARPENTER ST 6018 S ASHLAND AVE 5121 S JUSTINE ST 5539 S ASHLAND AVE 6001 S CARPENTER ST 1036 W 69TH ST 6635 S SEELEY AVE 6001 S CARPENTER ST 6729 S RACINE AVE 5749 S THROOP ST 6032 S JUSTINE ST 5842 S CARPENTER ST 110 W 59TH ST 5534 S ABERDEEN ST 5633 S THROOP ST 5633 S THROOP ST 1109 W 59TH ST 5633 S THROOP ST 1509 W 51ST ST 1509 W 51ST ST 1509 W 51ST ST 1509 W 51ST ST 1538 W 63RD ST 6108 S WINCHESTER AVE | Owned by City | B3-1 RS-3 B3-1 RS-3 RS-3 RS-3 RS-3 RS-3 RS-3 RS-3 RS-3 | 16 ENGLEWOOD 16 WEST ENGLEWOOD 16 WEST ENGLEWOOD 16 MEST ENGLEWOOD 16 MEST ENGLEWOOD 16 MEST ENGLEWOOD 16 WEST ENGLEWOOD 16 WEST ENGLEWOOD 16 ENGLEWOOD 16 ENGLEWOOD 16 ENGLEWOOD 16 ENGLEWOOD 16 ENGLEWOOD 16 WEST ENGLEWOOD 16 WEST ENGLEWOOD 16 WEST ENGLEWOOD 16 MEST ENGLEWOOD 16 ENGLEWOOD | Unverified - Partially Verified - | |
| 20-17-400-028-0000 20-17-403-005-0000 20-17-304-005-0000 20-17-304-005-0000 20-17-304-005-0000 20-17-304-005-0000 20-17-206-027-0000 20-17-226-027-0000 20-17-211-012-0000 20-17-417-022-0000 20-17-418-040-0000 20-17-418-040-0000 20-17-408-026-0000 20-17-13-013-0000 20-18-13-013-0000 20-19-113-013-0000 20-19-113-013-0000 20-19-129-025-0000 20-17-100-011-0000 20-19-129-010-0000 20-17-100-0000 20-17-100-0000 20-17-100-0000 20-17-100-0000 20-17-122-019-0000 20-17-122-019-0000 20-17-122-019-0000 20-17-122-019-0000 20-17-122-019-0000 20-17-122-019-0000 20-17-13-01-0000 20-17-13-01-0000 20-17-13-01-0000 20-17-13-01-0000 20-17-142-0000 20-17-142-0000 20-17-142-00000 20-17-142-00000 20-17-142-00000 20-17-140-00000 20-18-416-026-00000 20-00-0000000000000000000000 | 5959 S RACINE AVE 1009 W 59TH ST 1517 W 59TH ST 1517 W 59TH ST 2006 W 68TH PL 5832 S CARPENTER ST 6321 S MARSHFIELD AVE 6816 S MAY ST 5631 S CARPENTER ST 6321 S MARSHFIELD AVE 6816 S MAY ST 5631 S CARPENTER ST 6149 S MAY ST 6001 S ASHLAND AVE 1152 W 61ST ST 6001 S ASHLAND AVE 1152 W 61ST ST 6018 S ABERDEEN ST 6435 S HOYNE AVE 5121 S JUSTINE ST 5392 S ASHLAND AVE 5302 S ASHLAND AVE 5121 S JUSTINE ST 5393 S ASHLAND AVE 5302 S ASHLAND AVE 5303 S JUSTINE ST 6635 S SEELEY AVE 6001 S CARPENTER ST 6729 S RACINE AVE 5749 S THROOP ST 6032 S JUSTINE ST 5842 S CARPENTER ST 1101 W 59TH ST 5534 S ABERDEEN ST 5534 S ABERDEEN ST 5535 ST STROOP ST 11034 W 59TH ST 15240 S MAY ST 1509 W 51ST ST 1538 W 63RD ST 6188 S WINCHESTER AVE 5139 S PAULINA ST 1538 W 63RD ST 1538 W 63RD ST 1538 W 63RD ST | Owned by City | B3-1 RS-3 B3-1 RS-3 RS-3 RS-3 RS-3 RS-3 RS-3 RS-3 RS-3 | 16 ENGLEWOOD 16 WEST ENGLEWOOD 16 WEST ENGLEWOOD 16 NEW CITY 16 WEST ENGLEWOOD 16 NEW CITY 16 ENGLEWOOD 16 WEST ENGLEWOOD 16 WEST ENGLEWOOD 16 WEST ENGLEWOOD 16 WEST ENGLEWOOD 16 ENGLEWOOD 16 WEST ENGLEWOOD 16 NEW CITY 16 WEST ENGLEWOOD 16 NEW CITY 16 WEST ENGLEWOOD | Unverified - Partially Verified - Unverified - Partially Verified - Unverified | |
| 20-17-400-028-0000 20-17-403-005-0000 20-18-431-003-0000 20-18-310-03-0000 20-18-310-0000 20-17-304-005-0000 20-17-301-004-0000 20-19-207-004-0000 20-19-207-004-0000 20-17-211-012-0000 20-17-417-022-0000 20-17-417-022-0000 20-17-408-026-0000 20-17-408-026-0000 20-17-409-026-0000 20-17-409-026-0000 20-17-100-011-0000 20-19-113-013-0000 20-08-301-014-0000 20-19-129-025-0000 20-07-423-026-0000 20-17-222-023-0000 20-17-100-011-0000 20-19-129-014-0000 20-19-129-014-0000 20-17-122-019-0000 20-17-122-019-0000 20-17-128-0000 20-17-128-0000 20-17-141-001-0000 20-17-141-001-0000 20-17-141-001-0000 20-17-141-001-0000 20-17-141-001-0000 20-17-141-001-0000 20-17-141-001-0000 20-17-141-001-0000 20-17-141-001-0000 20-17-141-001-0000 20-17-308-032-0000 20-17-308-031-0000 20-17-308-031-0000 20-17-308-031-0000 20-17-308-031-0000 20-17-308-031-0000 20-17-332-0000 20-07-406-016-00000 20-07-406-016-00000 20-07-3332-029-0000 | 5959 S RACINE AVE 1009 W 59TH ST 6207 S MARSHFIELD AVE 1345 W 59TH ST 1517 W 59TH ST 1517 W 59TH ST 2006 W 68TH PL 5832 S CARPENTER ST 6321 S MARSHFIELD AVE 6816 S MAY ST 5631 S CARPENTER ST 6321 S MARSHFIELD AVE 6816 S MAY ST 5631 S CARPENTER ST 6149 S MAY ST 6001 S ASHLAND AVE 1152 W 61ST ST 6018 S ABERDEEN ST 6435 S HOYNE AVE 5121 S JUSTINE ST 5539 S ASHLAND AVE 5121 S JUSTINE ST 5539 S ASHLAND AVE 6608 S DAMEN AVE 5302 S ASHLAND AVE 6608 S DAMEN AVE 5302 S ASHLAND AVE 5749 S THROOP ST 6633 S SEELEY AVE 6001 S CARPENTER ST 6729 S RACINE AVE 5749 S THROOP ST 6838 S JUSTINE ST 5842 S CARPENTER ST 1110 W 59TH ST 5633 S THROOP ST 1100 S 571 S THROOP ST 1103 W 59TH ST 1563 S A SHERDEEN ST 1563 S THROOP ST 1563 S S SPAULINA ST 1569 S SPAULINA ST 1583 W 63RD ST 6108 S WINCHESTER AVE 5139 S PAULINA ST 1548 W 69TH ST 1548 W 69TH ST | Owned by City | B3-1 RS-3 RS-3 RS-3 RS-3 RS-3 RS-3 RS-3 RS-3 | 16 ENGLEWOOD 16 WEST ENGLEWOOD 16 WEST ENGLEWOOD 16 NEW CITY 16 WEST ENGLEWOOD 16 NEW CITY 16 ENGLEWOOD 16 WEST ENGLEWOOD 16 WEST ENGLEWOOD 16 WEST ENGLEWOOD 16 WEST ENGLEWOOD 16 NEW CITY 16 WEST ENGLEWOOD 16 NEW CITY 16 WEST ENGLEWOOD 16 NEW CITY 16 WEST ENGLEWOOD | Unverified - Partially Verified - Unverified | |
| 20-17-400-028-0000 20-17-403-005-0000 20-18-431-003-0000 20-17-304-005-0000 20-17-304-005-0000 20-17-301-004-0000 20-17-301-004-0000 20-17-226-027-0000 20-17-226-027-0000 20-17-211-012-0000 20-17-417-022-0000 20-17-417-022-0000 20-17-408-026-0000 20-17-409-026-0000 20-17-409-026-0000 20-17-100-011-0000 20-17-100-011-0000 20-17-100-011-0000 20-17-121-010-0000 20-17-121-010-0000 20-17-121-010-0000 20-17-121-010-0000 20-17-121-010-0000 20-17-121-010-0000 20-17-121-010-0000 20-17-121-010-0000 20-17-121-010-0000 20-17-121-010-0000 20-17-121-010-0000 20-17-121-010-0000 20-17-121-010-0000 20-17-121-010-0000 20-17-121-010-0000 20-17-121-010-0000 20-17-121-010-0000 20-17-114-010-0000 20-17-114-010-0000 20-17-114-010-0000 20-17-114-010-0000 20-17-114-010-0000 20-17-114-010-0000 20-17-114-010-0000 20-17-114-010-0000 20-17-114-010-0000 20-17-114-010-0000 20-17-114-010-0000 20-17-114-010-0000 20-17-114-010-0000 20-17-114-010-0000 20-17-114-010-0000 20-17-116-010-0000 20-17-116-010-0000 20-17-116-000000 20-17-116-00000000 20-17-116-00000000 20-20-016-0000 | 5959 S RACINE AVE 1009 W 59TH ST 6207 S MARSHFIELD AVE 1345 W 59TH ST 1517 W 59TH ST 1517 W 59TH ST 1517 W 59TH ST 1517 W 59TH ST 16321 S MARSHFIELD AVE 6816 S MAY ST 6321 S MARSHFIELD AVE 6816 S MAY ST 6631 S CARPENTER ST 6149 S MAY ST 6618 S CARPENTER ST 6149 S MAY ST 6018 S ABERDEEN ST 6435 S HOYNE AVE 5121 S JUSTINE ST 5539 S ASHLAND AVE 5121 S JUSTINE ST 5539 S ASHLAND AVE 6608 S DAMEN AVE 5302 S ASHLAND AVE 6714 S GREEN ST 1036 W 69TH ST 1036 W 69TH ST 6635 S SEELEY AVE 6001 S CARPENTER ST 1072 S RACINE AVE 5749 S THROOP ST 6638 S JUSTINE ST 5842 S CARPENTER ST 1110 W 59TH ST 5633 S HOROD ST 1110 W 59TH ST 5633 S THROOP ST 1509 W 51ST ST 1509 W 51ST ST 1509 W 51ST ST 1509 W 51ST ST 1535 W 63RD ST 15135 W 63RD ST 15135 W 63RD ST 51153 S PAULINA ST 1548 W 69TH ST 1522 W 63RD ST 5711 S ASHLAND AVE 6830 S CARPENTER ST | Owned by City Ow | B3-1 RS-3 RS-3 RS-3 RS-3 RS-3 RS-3 RS-3 RS-3 | 16 ENGLEWOOD 16 WEST ENGLEWOOD 16 WEST ENGLEWOOD 16 MEST ENGLEWOOD 16 NEW CITY 16 WEST ENGLEWOOD 16 NEW CITY 16 ENGLEWOOD 16 MEST ENGLEWOOD 16 ENGLEWOOD 16 WEST ENGLEWOOD 16 ENGLEWOOD 16 ENGLEWOOD 16 ENGLEWOOD 16 ENGLEWOOD 16 ENGLEWOOD 16 WEST ENGLEWOOD 16 ENGLEWOOD 16 ENGLEWOOD 16 ENGLEWOOD 16 ENGLEWOOD 16 ENGLEWOOD 16 WEST ENGLEWOOD 16 MEST ENGLEWOOD 16 MEST ENGLEWOOD 16 MEST ENGLEWOOD 16 WEST ENGLEWOOD 16 ENGLEWOOD 16 ENGLEWOOD 16 ENGLEWOOD 16 ENGLEWOOD 16 ENGLEWOOD 16 ENGLEWOOD | Unverified | |
| 20-17-400-028-0000 20-17-403-005-0000 20-17-304-005-0000 20-17-304-005-0000 20-17-304-005-0000 20-17-304-005-0000 20-17-206-027-0000 20-17-226-027-0000 20-17-211-012-0000 20-17-408-026-0000 20-17-408-026-0000 20-17-408-026-0000 20-17-408-026-0000 20-17-408-026-0000 20-19-113-013-0000 20-19-113-013-0000 20-19-129-026-0000 20-19-129-026-0000 20-17-408-026-0000 20-17-408-026-0000 20-17-408-026-0000 20-17-408-026-0000 20-17-428-026-0000 20-17-129-010-0000 20-17-129-010-0000 20-17-129-010-0000 20-17-129-010-0000 20-17-129-0000 20-17-129-0000 20-17-129-0000 20-17-129-0000 20-17-129-0000 20-17-129-0000 20-17-129-0000 20-17-129-0000 20-17-129-0000 20-17-129-0000 20-17-304-0000 20-17-304-0000 20-17-304-0000 20-17-304-0000 20-17-304-0000 20-17-304-00000 20-17-332-029-0000 20-17-332-029-0000 20-17-332-029-0000 20-17-1304-00000 20-20-100-0000 20-20-100-0000 20-20-100-0000 20-20-116-0000 20-20-209-016-00000 20-19-403-016-00000 20-19-403-016-00000 20-19-403-016-00000 20-19-403-016-00000 20-19-403-016-00000 20-19-403-016-00000 20-19-403-016-00000 20-19-403-016-00000 20-19-403-016-00000 | 5995 K RACINE AVE 1009 W 59TH ST 1517 W 59TH ST 1517 W 59TH ST 2006 W 68TH PI 5832 S CARPENTER ST 6321 S MARSHFIELD AVE 6816 S MAY ST 6321 S MARSHFIELD AVE 6816 S MAY ST 6601 S ASHLAND AVE 1152 W 61ST ST 6001 S ASHLAND AVE 1152 W 61ST ST 6018 S ABENDEN ST 6435 S HOYNE AVE 5121 S JUSTINE ST 5392 S ASHLAND AVE 5302 S ASHLAND AVE 6508 S DAMEN AVE 6508 S DAMEN AVE 6608 S DAMEN AVE 6608 S DAMEN AVE 5302 S ASHLAND AVE 5302 S ASHLAND AVE 5302 S ASHLAND AVE 5302 S ASHLAND SE 6635 S SEELEY AVE 6001 S CARPENTER ST 6729 S RACINE AVE 5749 S THROOP ST 6638 S JUSTINE ST 6838 S JUSTINE ST 6838 S JUSTINE ST 5638 S HAROOP ST 110 W 59TH ST 5534 S ABENDEEN ST 5534 S ABENDEEN ST 5534 S ABENDEEN ST 5535 ST HROOP ST 1349 W 59TH ST 15508 W 59TH ST 15508 W 59TH ST 15509 W 51ST ST 1535 W 63RD ST 151509 W 51ST ST 1538 W 69TH ST 1522 W 63RD ST 5711 S ASHLAND AVE 6830 S CARPENTER ST 6443 S MAY ST | Owned by City Ow | B3-1 RS-3 RS-3 RS-3 RS-3 RS-3 RS-3 RS-3 RS-3 | 16 ENGLEWOOD 16 WEST ENGLEWOOD 16 WEST ENGLEWOOD 16 ENGLEWOOD 16 ENGLEWOOD 16 ENGLEWOOD 16 WEST ENGLEWOOD 16 WEST ENGLEWOOD 16 ENGLEWOOD 16 ENGLEWOOD 16 ENGLEWOOD 16 ENGLEWOOD 16 WEST ENGLEWOOD 16 NEW CITY 16 WEST ENGLEWOOD 16 ENGLEWOOD 16 ENGLEWOOD 16 ENGLEWOOD 16 ENGLEWOOD 16 WEST ENGLEWOOD | Unverified - Partially Verified - Vinverified - Vinverifie | |
| 20-17-400-028-0000 20-17-403-005-0000 20-18-431-003-0000 20-17-304-005-0000 20-17-304-005-0000 20-17-301-004-0000 20-17-301-004-0000 20-17-226-027-0000 20-17-226-027-0000 20-17-211-012-0000 20-17-417-022-0000 20-17-417-022-0000 20-17-408-026-0000 20-17-409-026-0000 20-17-409-026-0000 20-17-100-011-0000 20-17-100-011-0000 20-17-100-011-0000 20-17-121-010-0000 20-17-121-010-0000 20-17-121-010-0000 20-17-121-010-0000 20-17-121-010-0000 20-17-121-010-0000 20-17-121-010-0000 20-17-121-010-0000 20-17-121-010-0000 20-17-121-010-0000 20-17-121-010-0000 20-17-121-010-0000 20-17-121-010-0000 20-17-121-010-0000 20-17-121-010-0000 20-17-121-010-0000 20-17-121-010-0000 20-17-114-010-0000 20-17-114-010-0000 20-17-114-010-0000 20-17-114-010-0000 20-17-114-010-0000 20-17-114-010-0000 20-17-114-010-0000 20-17-114-010-0000 20-17-114-010-0000 20-17-114-010-0000 20-17-114-010-0000 20-17-114-010-0000 20-17-114-010-0000 20-17-114-010-0000 20-17-114-010-0000 20-17-116-010-0000 20-17-116-010-0000 20-17-116-000000 20-17-116-00000000 20-17-116-00000000 20-20-016-0000 | 5959 S RACINE AVE 1009 W 59TH ST 6207 S MARSHFIELD AVE 1345 W 59TH ST 1517 W 59TH ST 1517 W 59TH ST 1517 W 59TH ST 1517 W 59TH ST 16321 S MARSHFIELD AVE 6816 S MAY ST 6321 S MARSHFIELD AVE 6816 S MAY ST 6631 S CARPENTER ST 6149 S MAY ST 6618 S CARPENTER ST 6149 S MAY ST 6018 S ABERDEEN ST 6435 S HOYNE AVE 5121 S JUSTINE ST 5539 S ASHLAND AVE 5121 S JUSTINE ST 5539 S ASHLAND AVE 6608 S DAMEN AVE 5302 S ASHLAND AVE 6714 S GREEN ST 1036 W 69TH ST 1036 W 69TH ST 6635 S SEELEY AVE 6001 S CARPENTER ST 1072 S RACINE AVE 5749 S THROOP ST 6638 S JUSTINE ST 5842 S CARPENTER ST 1110 W 59TH ST 5633 S HOROD ST 1110 W 59TH ST 5633 S THROOP ST 1509 W 51ST ST 1509 W 51ST ST 1509 W 51ST ST 1509 W 51ST ST 1535 W 63RD ST 15135 W 63RD ST 15135 W 63RD ST 51153 S PAULINA ST 1548 W 69TH ST 1522 W 63RD ST 5711 S ASHLAND AVE 6830 S CARPENTER ST | Owned by City Ow | B3-1 RS-3 RS-3 RS-3 RS-3 RS-3 RS-3 RS-3 RS-3 | 16 ENGLEWOOD 16 WEST ENGLEWOOD 16 WEST ENGLEWOOD 16 MEST ENGLEWOOD 16 NEW CITY 16 WEST ENGLEWOOD 16 NEW CITY 16 ENGLEWOOD 16 MEST ENGLEWOOD 16 ENGLEWOOD 16 WEST ENGLEWOOD 16 ENGLEWOOD 16 ENGLEWOOD 16 ENGLEWOOD 16 ENGLEWOOD 16 ENGLEWOOD 16 WEST ENGLEWOOD 16 ENGLEWOOD 16 ENGLEWOOD 16 ENGLEWOOD 16 ENGLEWOOD 16 ENGLEWOOD 16 WEST ENGLEWOOD 16 MEST ENGLEWOOD 16 MEST ENGLEWOOD 16 MEST ENGLEWOOD 16 WEST ENGLEWOOD 16 ENGLEWOOD 16 ENGLEWOOD 16 ENGLEWOOD 16 ENGLEWOOD 16 ENGLEWOOD 16 ENGLEWOOD | Unverified | |

| 20-07-408-029-0000 | 5210 S WINCHESTER AVE | Owned by City - | RS-3 | 16 NEW CITY | Unverified | - | - |
|------------------------------------------|----------------------------------------|---------------------------------|--------------|--------------------------------------|--------------------------|---|---|
| 20-20-301-034-0000 | 6726 S LAFLIN ST | Owned by City - | RS-3 | 16 WEST ENGLEWOOD | Unverified | - | - |
| 20-19-207-007-0000 | 6333 S MARSHFIELD AVE | Owned by City - | RS-3 | 16 WEST ENGLEWOOD | Unverified | - | - |
| 20-17-304-008-0000 | 1339 W 59TH ST | Owned by City - | RS-3 | 16 WEST ENGLEWOOD | Unverified | - | - |
| 20-17-114-029-0000 | 5610 S ELIZABETH ST | Owned by City - | RS-3 | 16 WEST ENGLEWOOD | Partially Verified | - | - |
| 20-08-301-021-0000 | 5135 S JUSTINE ST | Owned by City - | RS-3 | 16 NEW CITY | Unverified | - | - |
| 20-20-309-033-0000 | 6836 S LAFLIN ST | Owned by City - | RS-3 | 16 WEST ENGLEWOOD | Unverified | - | - |
| 20-07-305-056-0000 | 2032 W 52ND ST | Owned by City - | RS-3 | 16 NEW CITY | Unverified | - | - |
| 20-20-201-003-0000 | 1121 W 63RD ST | Owned by City - | C1-2 | 16 ENGLEWOOD | Unverified | - | - |
| 20-07-418-035-0000 | 5328 S HONORE ST | Owned by City - | RS-3 | 16 NEW CITY | Unverified | - | - |
| 20-08-301-013-0000 | 5119 S JUSTINE ST | Owned by City - | RS-3 | 16 NEW CITY | Unverified | - | _ |
| 20-07-408-047-0000 | 5256 S WINCHESTER AVE | Owned by City - | RS-3 | 16 NEW CITY | Unverified | - | - |
| 20-08-312-019-0000 | 5357 S ASHLAND AVE | Owned by City - | C1-2 | 16 NEW CITY | Unverified | - | - |
| 20-17-426-009-0000 | 6223 S ABERDEEN ST | Owned by City - | RS-3 | 16 ENGLEWOOD | Unverified | - | - |
| 20-17-202-013-0000 | 5529 S ABERDEEN ST | Owned by City - | RS-3 | 16 ENGLEWOOD | Unverified | - | _ |
| 20-17-301-010-0000 | 1501 W 59TH ST | Owned by City - | B3-1 | 16 WEST ENGLEWOOD | Unverified | - | _ |
| 20-20-110-038-0000 | 6436 S BISHOP ST | Owned by City - | RS-3 | 16 WEST ENGLEWOOD | Partially Verified | - | _ |
| 20-17-120-036-0000 | 5728 S ADA ST | Owned by City - | RS-3 | 16 WEST ENGLEWOOD | Unverified | - | _ |
| 20-17-110-019-0000 | 5647 S LAFLIN ST | Owned by City - | RS-3 | 16 WEST ENGLEWOOD | Partially Verified | - | _ |
| 20-17-426-021-0000 | 6208 S CARPENTER ST | Owned by City - | RS-3 | 16 ENGLEWOOD | Unverified | - | _ |
| 20-07-409-033-0000 | 5222 S WOLCOTT AVE | Owned by City - | RS-3 | 16 NEW CITY | Unverified | - | _ |
| 20-17-315-029-0000 | 6022 S RACINE AVE | Owned by City - | B1-1 | 16 WEST ENGLEWOOD | Partially Verified | - | _ |
| 20-20-210-023-0000 | 6406 S CARPENTER ST | Owned by City - | RS-3 | 16 ENGLEWOOD | Unverified | - | _ |
| 20-08-317-006-0000 | 5413 S JUSTINE ST | Owned by City - | RS-3 | 16 NEW CITY | Unverified | - | - |
| 20-17-418-005-0000 | 1047 W 61ST ST | Owned by City - | RS-3 | 16 ENGLEWOOD | Partially Verified | - | - |
| 20-19-112-015-0000 | 6441 S HAMILTON AVE | Owned by City - | RS-3 | 16 WEST ENGLEWOOD | Unverified | - | _ |
| 20-19-313-010-0000 | 6823 S BELL AVE | Owned by City - | M1-1 | 16 CHICAGO LAWN | Unverified | - | _ |
| 20-17-219-010-0000 | 5723 S CARPENTER ST | Owned by City - | RS-3 | 16 ENGLEWOOD | Unverified | - | _ |
| 20-17-103-006-0000 | 1401 W GARFIELD BLVD | Owned by City - | B3-2 | 16 WEST ENGLEWOOD | Unverified | - | _ |
| 20-17-222-027-0000 | 5726 S GREEN ST | Owned by City - | RS-3 | 16 ENGLEWOOD | Partially Verified | - | _ |
| 20-20-303-021-0000 | 6743 S BISHOP ST | Owned by City - | RS-3 | 16 WEST ENGLEWOOD | Unverified | - | _ |
| 20-20-208-047-0000 | 6450 S MAY ST | Owned by City - | RS-3 | 16 ENGLEWOOD | Unverified | = | _ |
| 20-20-111-012-0000 | 6429 S BISHOP ST | Owned by City - | RS-3 | 16 WEST ENGLEWOOD | Unverified | - | _ |
| 20-19-112-031-0000 | 6420 S HOYNE AVE | Owned by City - | RS-3 | 16 WEST ENGLEWOOD | Unverified | = | _ |
| 20-07-419-003-0000 | 5305 S HONORE ST | Owned by City - | RS-3 | 16 NEW CITY | Unverified | = | _ |
| 20-17-224-004-0000 | 5835 S RACINE AVE | Owned by City - | M1-1 | 16 ENGLEWOOD | Unverified | _ | _ |
| 20-17-318-013-0000 | 6129 S LAFLIN ST | Owned by City - | RS-3 | 16 WEST ENGLEWOOD | Partially Verified | = | _ |
| 20-17-122-045-0000 | 5752 S ELIZABETH ST | Owned by City - | RS-3 | 16 WEST ENGLEWOOD | Unverified | _ | _ |
| 20-19-308-008-0000 | 2107 W 67TH PL | Owned by City - | RS-2 | 16 WEST ENGLEWOOD | Unverified | _ | _ |
| 20-17-110-021-0000 | 1458 W 57TH ST | Owned by City - | RS-3 | 16 WEST ENGLEWOOD | Unverified | _ | _ |
| 20-20-225-027-0000 | 6620 S ABERDEEN ST | Owned by City - | RS-3 | 16 ENGLEWOOD | Unverified | _ | _ |
| 20-18-222-038-0000 | 5740 S MARSHFIELD AVE | Owned by City - | RS-3 | 16 WEST ENGLEWOOD | Unverified | | |
| 20-17-301-008-0000 | 1507 W 59TH ST | Owned by City - | B3-1 | 16 WEST ENGLEWOOD | Partially Verified | | |
| 20-18-222-020-0000 | 5751 S PAULINA ST | Owned by City - | RS-3 | 16 WEST ENGLEWOOD | Partially Verified | _ | _ |
| 20-17-300-041-0000 | 5953 S ASHLAND AVE | Owned by City - | C1-2 | 16 WEST ENGLEWOOD | Unverified | _ | _ |
| 20-20-202-032-0000 | 6338 S CARPENTER ST | Owned by City - | RS-3 | 16 ENGLEWOOD | Unverified | _ | _ |
| 20-17-129-019-0000 | 5812 S THROOP ST | Owned by City - | M1-1 | 16 WEST ENGLEWOOD | Partially Verified | _ | _ |
| 20-17-211-015-0000 | 5639 S CARPENTER ST | Owned by City - | RS-3 | 16 ENGLEWOOD | Unverified | _ | _ |
| 20-17-402-038-0000 | 5936 S CARPENTER ST | Owned by City - | RS-3 | 16 ENGLEWOOD | Partially Verified | = | _ |
| 20-17-125-033-0000 | 5856 S LAFLIN ST | Owned by City - | M1-1 | 16 WEST ENGLEWOOD | Partially Verified | - | _ |
| 20-17-327-010-0000 | 6233 S LAFLIN ST | Owned by City - | RS-3 | 16 WEST ENGLEWOOD | Partially Verified | - | _ |
| 20-17-418-010-0000 | 6111 S ABERDEEN ST | Owned by City - | RS-3 | 16 ENGLEWOOD | Partially Verified | - | - |
| 20-20-225-036-0000 | 6644 S ABERDEEN ST | Owned by City - | RS-3 | 16 ENGLEWOOD | Unverified | - | - |
| 20-17-424-018-0000 | 6210 S MAY ST | Owned by City - | RS-3 | 16 ENGLEWOOD | Partially Verified | - | - |
| 20-17-109-014-0000 | 5637 S JUSTINE ST | Owned by City - | RS-3 | 16 WEST ENGLEWOOD | Unverified | - | - |
| 20-17-426-020-0000 | 6206 S CARPENTER ST | Owned by City - | RS-3 | 16 ENGLEWOOD | Unverified | - | - |
| 20-18-222-026-0000 | 5708 S MARSHFIELD AVE | Owned by City - | RS-3 | 16 WEST ENGLEWOOD | Unverified | - | - |
| 20-17-427-032-0000 | 6238 S MORGAN ST | Owned by City - | RS-3 | 16 ENGLEWOOD | Unverified | - | - |
| 20-17-230-009-0000 | 5819 S PEORIA ST | Owned by City - | RS-3 | 16 ENGLEWOOD | Unverified | - | - |
| 20-17-110-048-0000 | 5656 S BISHOP ST | Owned by City - | RS-3 | 16 WEST ENGLEWOOD | Unverified | = | - |
| 20-18-207-003-0000 | 1619 W GARFIELD BLVD | Owned by City - | B3-2 | 16 WEST ENGLEWOOD | Unverified | = | - |
| 20-08-308-040-0000 | 5252 S JUSTINE ST | Owned by City - | RS-3 | 16 NEW CITY | Unverified | = | - |
| 20-17-109-043-0000 | 5654 S LAFLIN ST | Owned by City - | RS-3 | 16 WEST ENGLEWOOD | Unverified | = | - |
| 20-17-408-006-0000 | 6017 S RACINE AVE | Owned by City - | B1-1 | 16 ENGLEWOOD | Unverified | - | - |
| 20-19-406-011-0000 | 6719 S PAULINA ST | Owned by City - | RS-3 | 16 WEST ENGLEWOOD | Partially Verified | - | - |
| 20-17-316-005-0000 | 6113 S ASHLAND AVE | Owned by City - | B3-2 | 16 WEST ENGLEWOOD | Partially Verified | - | - |
| 20-17-408-045-0000 | 1140 W 61ST ST | Owned by City - | RS-3 | 16 ENGLEWOOD | Unverified | - | - |
| 20-19-122-020-0000 | 6551 S SEELEY AVE | Owned by City - | RS-3 | 16 WEST ENGLEWOOD | Unverified | - | - |
| 20-20-111-009-0000 | 6421 S BISHOP ST | Owned by City - | RS-3 | 16 WEST ENGLEWOOD | Unverified | - | - |
| 20-07-418-045-0000 | 5354 S HONORE ST | Owned by City - | RS-3 | 16 NEW CITY | Unverified | - | - |
| 20-18-431-015-0000 | 6239 S MARSHFIELD AVE | Owned by City - | RS-3 | 16 WEST ENGLEWOOD | Unverified | - | - |
| 20-17-208-011-0000 | 5627 S RACINE AVE | Owned by City - | RS-3 | 16 ENGLEWOOD | Partially Verified | - | - |
| 20-20-101-041-0000 | 6350 S LAFLIN ST | Owned by City - | RS-3 | 16 WEST ENGLEWOOD | Unverified | - | - |
| 20-07-415-003-0000 | 5209 S MARSHFIELD AVE | Owned by City - | RS-3 | 16 NEW CITY | Unverified | = | - |
| 20-17-427-002-0000 | 6203 S CARPENTER ST | Owned by City - | RS-3 | 16 ENGLEWOOD | Partially Verified | - | - |
| 20-17-119-016-0000 | 5739 S BISHOP ST | Owned by City - | RS-3 | 16 WEST ENGLEWOOD | Unverified | = | - |
| 20-17-122-032-0000 | 5719 S ELIZABETH ST | Owned by City - | RS-3 | 16 WEST ENGLEWOOD | Partially Verified | - | - |
| 20-17-223-016-0000 | 5751 S GREEN ST | Owned by City - | RS-3 | 16 ENGLEWOOD | Unverified | = | - |
| 20-18-214-040-0000 | 5642 S MARSHFIELD AVE | Owned by City - | RS-3 | 16 WEST ENGLEWOOD | Unverified | = | - |
| 20-17-202-021-0000 | 5518 S CARPENTER ST | Owned by City - | RS-3 | 16 ENGLEWOOD | Unverified | - | - |
| 20-18-215-016-0000 | 5641 S MARSHFIELD AVE | Owned by City - | RS-3 | 16 WEST ENGLEWOOD | Partially Verified | = | - |
| 20-08-301-018-0000 | 5129 S JUSTINE ST | Owned by City - | RS-3 | 16 NEW CITY | Unverified | - | - |
| 20-07-400-035-0000 | 5144 S WINCHESTER AVE | Owned by City - | RS-3 | 16 NEW CITY | Unverified | - | - |
| 20-17-230-028-0000 | 850 W 59TH ST | Owned by City - | C1-1 | 16 ENGLEWOOD | Unverified | - | - |
| 20-17-130-022-0000 | 5841 S THROOP ST | Owned by City - | M1-1 | 16 WEST ENGLEWOOD | Unverified | - | - |
| 20-17-213-001-0000 | 5601 S SANGAMON ST | Owned by City - | RS-3 | 16 ENGLEWOOD | Unverified | - | - |
| 20-17-118-047-0000 | 5758 S BISHOP ST | Owned by City - | RS-3 | 16 WEST ENGLEWOOD | Partially Verified | - | - |
| 20-18-416-023-0000 | 6100 S WINCHESTER AVE | Owned by City - | RS-3 | 16 WEST ENGLEWOOD | Partially Verified | Ē | - |
| 20-20-111-011-0000 | 6425 S BISHOP ST | Owned by City - | RS-3 | 16 WEST ENGLEWOOD | Unverified | Ē | - |
| 20-18-230-002-0000 | 5803 S PAULINA ST | Owned by City - | RS-3 | 16 WEST ENGLEWOOD | Unverified | - | - |
| 20-17-425-039-0000 | 1110 W 63RD ST | Owned by City - | C1-2 | 16 ENGLEWOOD | Unverified | - | - |
| 20-17-219-006-0000 | 5713 S CARPENTER ST | Owned by City - | RS-3 | 16 ENGLEWOOD | Partially Verified | - | - |
| 20-20-201-047-0000 | 6356 S ABERDEEN ST | Owned by City - | RS-3 | 16 ENGLEWOOD | Unverified | - | - |
| 20-07-410-034-0000 | 5230 S HONORE ST | Owned by City - | RS-3 RS-3 | 16 NEW CITY | Unverified | - | - |
| 20-17-103-009-0000 | 5519 S BISHOP ST | Owned by City - | RS-3 RS-3 | 16 WEST ENGLEWOOD | Unverified | - | - |
| 20-07-418-001-0000 | 5301 S WOLCOTT AVE | Owned by City - | | 16 NEW CITY 16 WEST ENGLEWOOD | Unverified | | - |
| 20-19-107-036-0000 | 6340 S DAMEN AVE | Owned by City - Owned by City - | RS-3 RS-3 | 16 WEST ENGLEWOOD 16 WEST ENGLEWOOD | Unverified Unverified | | - |
| 20-20-110-024 0000 | 6402 S BISHOP ST | | RS-3 RS-3 | 16 WEST ENGLEWOOD 16 WEST ENGLEWOOD | Unverified | | - |
| 20-20-110-024-0000 | 6758 S ILISTINE ST | | | | | | |
| 20-20-300-044-0000 | 6758 S JUSTINE ST 6825 S RACINE AVE | Owned by City - Owned by City - | | | | - | - |
| 20-20-300-044-0000 20-20-416-008-0000 | 6825 S RACINE AVE | Owned by City - | RS-3 | 16 ENGLEWOOD | Partially Verified | - | - |
| 20-20-300-044-0000 | | | | | | - | - |

| 20-20-210-040-0000 | 6446 S CARPENTER ST | Owned by City - | RS-3 | 16 ENGLEWOOD | Partially Verified | | |
|--------------------|-----------------------|-----------------|---------|-------------------|--------------------|---|---|
| 20-07-410-026-0000 | 5210 S HONORE ST | Owned by City - | RS-3 | 16 NEW CITY | Unverified | | |
| 20-07-417-009-0000 | 5323 S WINCHESTER AVE | Owned by City - | RS-3 | 16 NEW CITY | Unverified | | |
| 20-17-102-009-0000 | 1435 W GARFIELD BLVD | Owned by City - | RT-4 | 16 WEST ENGLEWOOD | Unverified | | |
| 20-17-416-003-0000 | 6107 S RACINE AVE | Owned by City - | RS-3 | 16 ENGLEWOOD | Partially Verified | | |
| 20-07-409-029-0000 | 5214 S WOLCOTT AVE | Owned by City - | RS-3 | 16 NEW CITY | Unverified | | |
| 20-17-417-035-0000 | 6148 S ABERDEEN ST | Owned by City - | RS-3 | 16 ENGLEWOOD | Partially Verified | | |
| 20-17-423-051-0000 | 806 W 63RD ST | Owned by City - | PD 1227 | 16 ENGLEWOOD | Unverified | | |
| 20-17-401-033-0000 | 5922 S ABERDEEN ST | Owned by City - | RS-3 | 16 ENGLEWOOD | Unverified | | |
| 20-17-226-040-0000 | 1036 W 59TH ST | Owned by City - | B3-1 | 16 ENGLEWOOD | Partially Verified | | |
| 20-17-402-036-0000 | 5932 S CARPENTER ST | Owned by City - | RS-3 | 16 ENGLEWOOD | Unverified | | |
| 20-20-201-006-0000 | 1113 W 63RD ST | Owned by City - | C1-2 | 16 ENGLEWOOD | Unverified | | |
| 20-17-109-022-0000 | 5659 S JUSTINE ST | Owned by City - | RS-3 | 16 WEST ENGLEWOOD | Unverified | | |
| 20-20-200-027-0000 | 6320 S MAY ST | Owned by City - | RS-3 | 16 ENGLEWOOD | Unverified | | |
| 20-07-418-014-0000 | 5335 S WOLCOTT AVE | Owned by City - | RS-3 | 16 NEW CITY | Unverified | - | |
| 20-17-229-027-0000 | 5842 S PEORIA ST | Owned by City - | RS-3 | 16 ENGLEWOOD | Unverified | | |
| 20-17-427-001-0000 | 6201 S CARPENTER ST | Owned by City - | RS-3 | 16 ENGLEWOOD | Unverified | - | |
| 20-17-418-025-0000 | 6153 S ABERDEEN ST | Owned by City - | RS-3 | 16 ENGLEWOOD | Unverified | - | |
| 20-17-332-028-0000 | 1226 W 63RD ST | Owned by City - | C1-2 | 16 WEST ENGLEWOOD | Unverified | | |
| 20-20-104-001-0000 | 1357 W 63RD ST | Owned by City - | PD 911 | 16 WEST ENGLEWOOD | Unverified | | |
| 20-07-305-059-0000 | 2024 W 52ND ST | Owned by City - | RS-3 | 16 NEW CITY | Unverified | | |
| 20-17-130-021-0000 | 5839 S THROOP ST | Owned by City - | M1-1 | 16 WEST ENGLEWOOD | Unverified | | |
| 20-20-225-035-0000 | 6642 S ABERDEEN ST | Owned by City - | RS-3 | 16 ENGLEWOOD | Unverified | | |
| 20-17-118-028-0000 | 5545 S BISHOP ST | Owned by City - | RS-3 | 16 WEST ENGLEWOOD | Unverified | - | |
| 20-20-102-040-0000 | 6348 S BISHOP ST | Owned by City - | RS-3 | 16 WEST ENGLEWOOD | Unverified | | |
| 20-17-424-029-0000 | 6238 S MAY ST | Owned by City - | RS-3 | 16 ENGLEWOOD | Unverified | | |
| 20-17-110-032-0000 | 5612 S BISHOP ST | Owned by City - | RS-3 | 16 WEST ENGLEWOOD | Unverified | | |
| 20-17-332-014-0000 | 6239 S ELIZABETH ST | Owned by City - | RS-3 | 16 WEST ENGLEWOOD | Unverified | | |
| 20-17-109-041-0000 | 5650 S LAFLIN ST | Owned by City - | RS-3 | 16 WEST ENGLEWOOD | Unverified | | |
| 20-17-401-036-0000 | 5928 S ABERDEEN ST | Owned by City - | RS-3 | 16 ENGLEWOOD | Partially Verified | | |
| 20-17-102-034-0000 | 5544 S BISHOP ST | Owned by City - | RS-3 | 16 WEST ENGLEWOOD | Unverified | | |
| 20-18-222-028-0000 | 5712 S MARSHFIELD AVE | Owned by City - | RS-3 | 16 WEST ENGLEWOOD | Unverified | | |
| 20-17-127-001-0000 | 5801 S BISHOP ST | Owned by City - | RS-3 | 16 WEST ENGLEWOOD | Unverified | | |
| 20-17-222-003-0000 | 5709 S PEORIA ST | Owned by City - | RS-3 | 16 ENGLEWOOD | Unverified | _ | |
| 20-17-109-039-0000 | 5646 S LAFLIN ST | Owned by City - | RS-3 | 16 WEST ENGLEWOOD | Unverified | _ | |
| 20-17-401-041-0000 | 5942 S ABERDEEN ST | Owned by City - | RS-3 | 16 ENGLEWOOD | Unverified | _ | |
| 20-17-425-004-0000 | 6209 S MAY ST | Owned by City - | RS-3 | 16 ENGLEWOOD | Unverified | _ | |
| 20-17-419-015-0000 | 6131 S CARPENTER ST | Owned by City - | RS-3 | 16 ENGLEWOOD | Unverified | _ | |
| 20-17-401-040-0000 | 5940 S ABERDEEN ST | Owned by City - | RS-3 | 16 ENGLEWOOD | Unverified | _ | |
| 20-07-424-033-0000 | 5438 S WINCHESTER AVE | Owned by City - | RS-3 | 16 NEW CITY | Unverified | | |
| 20-19-401-030-0000 | 6720 S WOLCOTT AVE | Owned by City - | RS-3 | 16 WEST ENGLEWOOD | Unverified | | |
| 20-17-115-040-0000 | 5640 S RACINE AVE | Owned by City - | B1-1 | 16 WEST ENGLEWOOD | Unverified | | |
| 20-17-400-012-0000 | 5919 S RACINE AVE | Owned by City - | RS-3 | 16 ENGLEWOOD | Partially Verified | | |
| 20-07-417-042-0000 | 5342 S WOLCOTT AVE | Owned by City - | RS-3 | 16 NEW CITY | Unverified | | |
| 20-17-330-021-0000 | 1314 W 63RD ST | Owned by City - | RS-3 | 16 WEST ENGLEWOOD | Unverified | | |
| 20-17-410-014-0000 | 6039 S ABERDEEN ST | Owned by City - | RS-3 | 16 ENGLEWOOD | Unverified | | |
| 20-20-410-042-0000 | 1034 W 69TH ST | Owned by City - | RS-3 | 16 ENGLEWOOD | Unverified | | |
| 20-08-308-039-0000 | 5250 S JUSTINE ST | Owned by City - | RS-3 | 16 NEW CITY | Unverified | | |
| 20-17-122-031-0000 | 5718 S ELIZABETH ST | Owned by City - | RS-3 | 16 WEST ENGLEWOOD | Unverified | _ | |
| 20-17-213-018-0000 | 5600 S PEORIA ST | Owned by City - | RS-3 | 16 ENGLEWOOD | Partially Verified | _ | |
| 20-17-419-010-0000 | 6119 S CARPENTER ST | Owned by City - | RS-3 | 16 ENGLEWOOD | Partially Verified | _ | |
| 20-17-224-023-0000 | 1152 W 59TH ST | Owned by City - | C1-1 | 16 ENGLEWOOD | Partially Verified | _ | |
| 20-07-423-028-0000 | 5308 S ASHLAND AVE | Owned by City - | C1-2 | 16 NEW CITY | Unverified | | |
| 20-07-425-002-0000 | 5403 S WINCHESTER AVE | Owned by City - | RS-3 | 16 NEW CITY | Unverified | _ | |
| 20-07-425-010-0000 | 5425 S WINCHESTER AVE | Owned by City - | RS-3 | 16 NEW CITY | Unverified | _ | |
| 20-17-408-041-0000 | 1150 W 61ST ST | Owned by City - | RS-3 | 16 ENGLEWOOD | Unverified | | |
| 20-17-121-024-0000 | 5700 S THROOP ST | Owned by City - | RS-3 | 16 WEST ENGLEWOOD | Partially Verified | | |
| 20-07-424-010-0000 | 5427 S DAMEN AVE | Owned by City - | RS-3 | 16 NEW CITY | Unverified | | |
| 20-17-315-041-0000 | 6052 S RACINE AVE | Owned by City - | B3-1 | 16 WEST ENGLEWOOD | Unverified | | |
| 20-20-300-012-0000 | 6733 S ASHLAND AVE | Owned by City - | B3-2 | 16 WEST ENGLEWOOD | Partially Verified | | |
| 20-07-422-032-0000 | 5320 S MARSHFIELD AVE | Owned by City - | RS-3 | 16 NEW CITY | Unverified | | |
| 20-07-417-021-0000 | 5351 S WINCHESTER AVE | Owned by City - | RS-3 | 16 NEW CITY | Unverified | - | |
| 20-17-200-006-0000 | 1141 W GARFIELD BLVD | Owned by City - | B3-2 | 16 ENGLEWOOD | Unverified | - | |
| 20-17-229-031-0000 | 916 W 59TH ST | Owned by City - | B3-1 | 16 ENGLEWOOD | Partially Verified | - | |
| 20-17-400-008-0000 | 1139 W 59TH ST | Owned by City - | B3-1 | 16 ENGLEWOOD | Partially Verified | - | |
| 20-07-411-014-0000 | 5237 S HONORE ST | Owned by City - | RS-3 | 16 NEW CITY | Unverified | - | |
| 20-17-119-010-0000 | 5725 S BISHOP ST | Owned by City - | RS-3 | 16 WEST ENGLEWOOD | Unverified | - | |
| 20-17-329-036-0000 | 1334 W 63RD ST | Owned by City - | PD 911 | 16 WEST ENGLEWOOD | Partially Verified | - | |
| 20-20-110-033-0000 | 6426 S BISHOP ST | Owned by City - | RS-3 | 16 WEST ENGLEWOOD | Unverified | - | |
| 20-17-401-037-0000 | 5932 S ABERDEEN ST | Owned by City - | RS-3 | 16 ENGLEWOOD | Unverified | - | |
| 20-18-214-013-0000 | 5633 S PAULINA ST | Owned by City - | RS-3 | 16 WEST ENGLEWOOD | Unverified | - | |
| 20-17-314-030-0000 | 6026 S ELIZABETH ST | Owned by City - | RS-3 | 16 WEST ENGLEWOOD | Unverified | - | |
| 20-07-402-018-0000 | 5135 S WOLCOTT AVE | Owned by City - | RS-3 | 16 NEW CITY | Unverified | - | |
| 20-20-210-039-0000 | 6444 S CARPENTER ST | Owned by City - | RS-3 | 16 ENGLEWOOD | Partially Verified | - | |
| 20-17-419-001-0000 | 1023 W 61ST ST | Owned by City - | RS-3 | 16 ENGLEWOOD | Partially Verified | | - |
| 20-20-115-002-0000 | 6503 S BISHOP ST | Owned by City - | RS-3 | 16 WEST ENGLEWOOD | Unverified | - | |
| 20-20-209-041-0000 | 6450 S ABERDEEN ST | Owned by City - | RS-3 | 16 ENGLEWOOD | Unverified | - | |
| 20-20-201-017-0000 | 6335 S MAY ST | Owned by City - | RS-3 | 16 ENGLEWOOD | Unverified | - | |
| 20-17-209-042-0000 | 5648 S ABERDEEN ST | Owned by City - | RS-3 | 16 ENGLEWOOD | Unverified | - | |
| 20-07-423-027-0000 | 5306 S ASHLAND AVE | Owned by City - | C1-2 | 16 NEW CITY | Unverified | - | |
| 20-17-219-042-0000 | 5748 S MORGAN ST | Owned by City - | RS-3 | 16 ENGLEWOOD | Partially Verified | - | |
| 20-07-416-025-0000 | 5304 S WINCHESTER AVE | Owned by City - | RS-3 | 16 NEW CITY | Unverified | - | |
| 20-07-431-009-0000 | 5421 S MARSHFIELD AVE | Owned by City - | RS-3 | 16 NEW CITY | Unverified | - | |
| 20-08-309-016-0000 | 5243 S JUSTINE ST | Owned by City - | RS-3 | 16 NEW CITY | Unverified | - | |
| 20-17-226-013-0000 | 5837 S ABERDEEN ST | Owned by City - | RS-3 | 16 ENGLEWOOD | Unverified | - | |
| 20-07-417-046-0000 | 5352 S WOLCOTT AVE | Owned by City - | RS-3 | 16 NEW CITY | Unverified | - | |
| 20-07-400-036-0000 | 5146 S WINCHESTER AVE | Owned by City - | RS-3 | 16 NEW CITY | Unverified | - | |
| 20-20-111-023-0000 | 6457 S BISHOP ST | Owned by City - | RS-3 | 16 WEST ENGLEWOOD | Partially Verified | - | |
| 20-20-201-002-0000 | 1123 W 63RD ST | Owned by City - | C1-2 | 16 ENGLEWOOD | Unverified | - | |
| 20-17-210-023-0000 | 1048 W 57TH ST | Owned by City - | RS-3 | 16 ENGLEWOOD | Unverified | - | |
| 20-17-408-032-0000 | 6032 S MAY ST | Owned by City - | RS-3 | 16 ENGLEWOOD | Partially Verified | - | |
| 20-17-118-025-0000 | 5704 S BISHOP ST | Owned by City - | RS-3 | 16 WEST ENGLEWOOD | Partially Verified | - | |
| 20-07-402-027-0000 | 5157 S WOLCOTT AVE | Owned by City - | RS-3 | 16 NEW CITY | Unverified | - | |
| 20-17-400-007-0000 | 1141 W 59TH ST | Owned by City - | B3-1 | 16 ENGLEWOOD | Unverified | - | |
| 20-17-218-025-0000 | 5702 S CARPENTER ST | Owned by City - | RS-3 | 16 ENGLEWOOD | Partially Verified | - | |
| 20-07-404-036-0000 | 5132 S HERMITAGE AVE | Owned by City - | RS-3 | 16 NEW CITY | Unverified | - | |
| 20-17-227-013-0000 | 5839 S CARPENTER ST | Owned by City - | RS-3 | 16 ENGLEWOOD | Partially Verified | - | |
| 20-17-312-044-0000 | 1336 W 61ST ST | Owned by City - | RS-3 | 16 WEST ENGLEWOOD | Unverified | - | |
| 20-17-423-046-0000 | 6126 S HALSTED ST | Owned by City - | B2-2 | 16 ENGLEWOOD | Unverified | - | |
| 20-17-400-029-0000 | 5918 S MAY ST | Owned by City - | RS-3 | 16 ENGLEWOOD | Partially Verified | - | |
| 20-17-100-013-0000 | 5543 S ASHLAND AVE | Owned by City - | B3-2 | 16 WEST ENGLEWOOD | Partially Verified | - | |
| | | | | | | | |

| 20-19-127-016-0000 | 6639 S HAMILTON AVE | Owned by City - | RS-3 | 16 WEST ENGLEWOOD | Unverified | - | - |
|------------------------------------------|-----------------------------------------|------------------------------------|----------------|-------------------------------------|------------------------------------------|---|---|
| 20-08-301-005-0000 | 1509 W 51ST ST | Owned by City - | B3-2 | 16 NEW CITY | Partially Verified | - | - |
| 20-20-102-037-0000 | 6340 S BISHOP ST | Owned by City - | RS-3 | 16 WEST ENGLEWOOD | Unverified | - | - |
| 20-20-401-006-0000 | 6713 S MAY ST | Owned by City - | RS-3 | 16 ENGLEWOOD | Unverified | - | - |
| 20-07-410-029-0000 | 5218 S HONORE ST | Owned by City - | RS-3 | 16 NEW CITY | Unverified | - | - |
| 20-19-116-003-0000 | 6507 S CLAREMONT AVE | Owned by City - | RS-2 | 16 CHICAGO LAWN | Unverified | - | - |
| 20-07-424-026-0000 | 5422 S WINCHESTER AVE | Owned by City - | RS-3 | 16 NEW CITY | Unverified | - | - |
| 20-20-200-029-0000 20-17-125-006-0000 | 6326 S MAY ST 5815 S JUSTINE ST | Owned by City - Owned by City - | RS-3 RS-3 | 16 ENGLEWOOD 16 WEST ENGLEWOOD | Partially Verified Partially Verified | - | - |
| 20-07-401-030-0000 | 5116 S WOLCOTT AVE | Owned by City - | RS-3 | 16 NEW CITY | Unverified | - | - |
| 20-07-401-030-0000 | 5350 S WOLCOTT AVE | Owned by City - | RS-3 | 16 NEW CITY | Unverified | - | - |
| 20-17-211-035-0000 | 5630 S MORGAN ST | Owned by City - | RS-3 | 16 ENGLEWOOD | Unverified | _ | _ |
| 20-18-431-010-0000 | 6227 S MARSHFIELD AVE | Owned by City - | RS-3 | 16 WEST ENGLEWOOD | Unverified | - | - |
| 20-20-210-024-0000 | 6408 S CARPENTER ST | Owned by City - | RS-3 | 16 ENGLEWOOD | Unverified | - | - |
| 20-17-124-023-0000 | 5814 S JUSTINE ST | Owned by City - | RS-3 | 16 WEST ENGLEWOOD | Unverified | - | - |
| 20-20-102-015-0000 | 6331 S LAFLIN ST | Owned by City - | RS-3 | 16 WEST ENGLEWOOD | Unverified | - | - |
| 20-17-226-020-0000 | 5806 S CARPENTER ST | Owned by City - | RS-3 | 16 ENGLEWOOD | Unverified | - | - |
| 20-20-201-029-0000 | 6320 S ABERDEEN ST | Owned by City - | RS-3 | 16 ENGLEWOOD | Partially Verified | - | - |
| 20-19-400-028-0000 | 6714 S WINCHESTER AVE | Owned by City - | RS-3 | 16 WEST ENGLEWOOD | Unverified | - | - |
| 20-08-309-003-0000 | 5215 S JUSTINE ST | Owned by City - | RS-3 | 16 NEW CITY | Unverified | - | - |
| 20-20-201-013-0000 | 6325 S MAY ST | Owned by City - | RS-3 | 16 ENGLEWOOD | Unverified | - | - |
| 20-17-416-044-0000 | 6105 S RACINE AVE | Owned by City - | RS-3 | 16 ENGLEWOOD | Partially Verified | - | - |
| 20-17-100-022-0000 20-19-406-016-0000 | 5540 S JUSTINE ST 6730 S PAULINA ST | Owned by City - Owned by City - | RS-3 PD 920 | 16 WEST ENGLEWOOD 16 WEST ENGLEWOOD | Unverified Partially Verified | - | - |
| 20-20-316-019-0000 | 6943 S ASHLAND AVE | Owned by City - | RS-2 | 16 WEST ENGLEWOOD | Unverified | | - |
| 20-17-125-016-0000 | 5802 S LAFLIN ST | Owned by City - | RS-3 | 16 WEST ENGLEWOOD | Partially Verified | - | |
| 20-17-217-053-0000 | 5729 S MAY ST | Owned by City - | RS-3 | 16 ENGLEWOOD | Unverified | - | _ |
| 20-19-313-015-0000 | 6841 S BELL AVE | Owned by City - | M1-1 | 16 CHICAGO LAWN | Unverified | - | - |
| 20-20-104-004-0000 | 1333 W 63RD ST | Owned by City - | PD 911 | 16 WEST ENGLEWOOD | Unverified | - | - |
| 20-17-400-002-0000 | 1153 W 59TH ST | Owned by City - | B3-1 | 16 ENGLEWOOD | Unverified | - | - |
| 20-17-113-007-0000 | 5617 S ADA ST | Owned by City - | RS-3 | 16 WEST ENGLEWOOD | Unverified | - | - |
| 20-17-203-006-0000 | 1005 W GARFIELD BLVD | Owned by City - | RT-4 | 16 ENGLEWOOD | Unverified | - | - |
| 20-20-402-013-0000 | 6733 S ABERDEEN ST | Owned by City - | RS-3 | 16 ENGLEWOOD | Unverified | - | - |
| 20-20-410-019-0000 | 6847 S ABERDEEN ST | Owned by City - | RS-3 | 16 ENGLEWOOD | Partially Verified | - | - |
| 20-19-107-043-0000 | 6321 S SEELEY AVE | Owned by City - | RS-3 | 16 WEST ENGLEWOOD | Unverified | - | - |
| 20-17-116-027-0000 | 5718 S JUSTINE ST | Owned by City - | RS-3 | 16 WEST ENGLEWOOD | Partially Verified | - | - |
| 20-17-114-017-0000 | 5641 S THROOP ST | Owned by City - | RS-3 | 16 WEST ENGLEWOOD | Unverified | - | - |
| 20-20-410-029-0000 | 6828 S CARPENTER ST | Owned by City - | RS-3 | 16 ENGLEWOOD | Unverified | - | - |
| 20-18-222-019-0000 | 5749 S PAULINA ST | Owned by City - | RS-3 | 16 WEST ENGLEWOOD | Partially Verified | - | - |
| 20-17-119-040-0000 20-08-317-010-0000 | 5738 S LOOMIS BLVD 5425 S JUSTINE ST | Owned by City - | RS-3 RS-3 | 16 WEST ENGLEWOOD 16 NEW CITY | Unverified Unverified | - | - |
| 20-20-101-014-0000 | 6329 S JUSTINE ST | Owned by City - Owned by City - | RS-3 | 16 WEST ENGLEWOOD | Unverified | | - |
| 20-20-202-037-0000 | 6354 S CARPENTER ST | Owned by City - | RS-3 | 16 ENGLEWOOD | Unverified | - | |
| 20-07-417-047-0000 | 5354 S WOLCOTT AVE | Owned by City - | RS-3 | 16 NEW CITY | Unverified | - | _ |
| 20-17-114-027-0000 | 5604 S ELIZABETH ST | Owned by City - | RS-3 | 16 WEST ENGLEWOOD | Partially Verified | _ | _ |
| 20-17-418-020-0000 | 6141 S ABERDEEN ST | Owned by City - | RS-3 | 16 ENGLEWOOD | Unverified | - | - |
| 20-17-312-032-0000 | 6034 S ADA ST | Owned by City - | RS-3 | 16 WEST ENGLEWOOD | Unverified | - | - |
| 20-07-305-010-0000 | 5158 S HOYNE AVE | Owned by City - | RS-3 | 16 NEW CITY | Unverified | - | - |
| 20-07-417-022-0000 | 5353 S WINCHESTER AVE | Owned by City - | RS-3 | 16 NEW CITY | Unverified | - | - |
| 20-17-321-038-0000 | 6130 S THROOP ST | Owned by City - | RS-3 | 16 WEST ENGLEWOOD | Unverified | - | - |
| 20-08-300-027-0000 | 5116 S JUSTINE ST | Owned by City - | RS-3 | 16 NEW CITY | Unverified | - | - |
| 20-20-309-024-0000 | 6812 S LAFLIN ST | Owned by City - | RS-3 | 16 WEST ENGLEWOOD | Partially Verified | - | - |
| 20-18-416-002-0000 | 6105 S DAMEN AVE | Owned by City - | RS-3 | 16 WEST ENGLEWOOD | Unverified | - | - |
| 20-20-217-015-0000 | 6535 S MAY ST | Owned by City - | RS-3 | 16 ENGLEWOOD | Unverified | - | - |
| 20-17-210-042-0000 | 1040 W 57TH ST | Owned by City - | RS-3 | 16 ENGLEWOOD | Unverified | - | - |
| 20-17-114-020-0000 20-20-315-015-0000 | 5649 S THROOP ST 6837 S RACINE AVE | Owned by City - Owned by City - | RS-3 B1-1 | 16 WEST ENGLEWOOD 16 ENGLEWOOD | Unverified Partially Verified | - | - |
| 20-17-127-003-0000 | 5805 S BISHOP ST | Owned by City - | RS-3 | 16 WEST ENGLEWOOD | Unverified | - | - |
| 20-17-108-029-0000 | 5618 S JUSTINE ST | Owned by City - | RS-3 | 16 WEST ENGLEWOOD | Unverified | - | _ |
| 20-17-302-001-0000 | 5901 S LAFLIN ST | Owned by City - | C1-1 | 16 WEST ENGLEWOOD | Unverified | _ | _ |
| 20-17-418-041-0000 | 6150 S CARPENTER ST | Owned by City - | RS-3 | 16 ENGLEWOOD | Unverified | - | - |
| 20-20-101-002-0000 | 1517 W 63RD ST | Owned by City - | B3-2 | 16 WEST ENGLEWOOD | Unverified | - | - |
| 20-07-308-076-0000 | 2022 W 52ND PL | Owned by City - | RS-3 | 16 NEW CITY | Unverified | - | - |
| 20-08-317-015-0000 | 5437 S JUSTINE ST | Owned by City - | RS-3 | 16 NEW CITY | Unverified | - | - |
| 20-20-402-014-0000 | 6735 S ABERDEEN ST | Owned by City - | RS-3 | 16 ENGLEWOOD | Unverified | - | - |
| 20-17-424-031-0000 | 6242 S MAY ST | Owned by City - | RS-3 | 16 ENGLEWOOD | Partially Verified | - | - |
| 20-17-118-003-0000 | 5707 S LAFLIN ST | Owned by City - | RS-3 | 16 WEST ENGLEWOOD | Unverified | - | - |
| 20-17-426-026-0000 | 6220 S CARPENTER ST | Owned by City - | RS-3 | 16 ENGLEWOOD | Partially Verified | - | - |
| 20-17-102-019-0000 20-17-202-010-0000 | 5539 S LAFLIN ST 5523 S ABERDEEN ST | Owned by City - Owned by City - | RS-3 RS-3 | 16 WEST ENGLEWOOD 16 ENGLEWOOD | Partially Verified Unverified | - | - |
| 20-17-202-010-0000 | 6800 S CARPENTER ST | Owned by City - Owned by City - | RS-3 | 16 ENGLEWOOD | Partially Verified | - | - |
| 20-17-124-030-0000 | 1542 W 59TH ST | Owned by City - | M1-1 | 16 WEST ENGLEWOOD | Unverified | - | _ |
| 20-07-401-035-0000 | 5128 S WOLCOTT AVE | Owned by City - | RS-3 | 16 NEW CITY | Unverified | _ | _ |
| 20-20-101-038-0000 | 6342 S LAFLIN ST | Owned by City - | RS-3 | 16 WEST ENGLEWOOD | Unverified | - | - |
| 20-17-302-002-0000 | 1445 W 59TH ST | Owned by City - | C1-1 | 16 WEST ENGLEWOOD | Unverified | = | - |
| 20-17-425-031-0000 | 6240 S ABERDEEN ST | Owned by City - | RS-3 | 16 ENGLEWOOD | Partially Verified | - | - |
| 20-07-402-026-0000 | 5155 S WOLCOTT AVE | Owned by City - | RS-3 | 16 NEW CITY | Unverified | - | - |
| 20-20-104-003-0000 | 1337 W 63RD ST | Owned by City - | PD 911 | 16 WEST ENGLEWOOD | Unverified | - | - |
| 20-17-118-006-0000 | 5715 S LAFLIN ST | Owned by City - | RS-3 | 16 WEST ENGLEWOOD | Unverified | - | - |
| 20-18-214-001-0000 | 5601 S PAULINA ST | Owned by City - | RS-3 | 16 WEST ENGLEWOOD | Unverified | - | - |
| 20-08-312-024-0000 | 5308 S JUSTINE ST | Owned by City - | RS-3 | 16 NEW CITY | Unverified | - | - |
| 20-17-220-001-0000 | 5701 S MORGAN ST | Owned by City - Owned by City - | RS-3 | 16 ENGLEWOOD | Partially Verified | - | - |
| 20-17-126-006-0000 20-20-113-033-0000 | 5813 S LAFLIN ST 6524 S LAFLIN ST | | RS-3 RS-3 | 16 WEST ENGLEWOOD 16 WEST ENGLEWOOD | Unverified Unverified | - | - |
| 20-20-113-033-0000 | 6713 S RACINE AVE | Owned by City - Owned by City - | R3-3 B3-1 | 16 ENGLEWOOD | Partially Verified | - | - |
| 20-17-400-042-0000 | 5948 S MAY ST | Owned by City - | RS-3 | 16 ENGLEWOOD | Unverified | _ | _ |
| 20-17-401-043-0000 | 5948 S ABERDEEN ST | Owned by City - | RS-3 | 16 ENGLEWOOD | Unverified | - | - |
| 20-20-211-023-0000 | 6500 S MAY ST | Owned by City - | RS-3 | 16 ENGLEWOOD | Unverified | - | - |
| 20-17-107-030-0000 | 5544 S RACINE AVE | Owned by City - | B1-1 | 16 WEST ENGLEWOOD | Partially Verified | - | - |
| 25-18-421-038-0000 | 1141 W 63RD ST | Owned by City - | C1-2 | 16 ENGLEWOOD | Partially Verified | - | - |
| 20-17-409-007-0000 | 6019 S MAY ST | Owned by City - | RS-3 | 16 ENGLEWOOD | Unverified | - | - |
| 20-18-408-047-0000 | 6058 S WINCHESTER AVE | Owned by City - | RS-3 | 16 WEST ENGLEWOOD | Unverified | Ē | - |
| 20-07-417-036-0000 | 5328 S WOLCOTT AVE | Owned by City - | RS-3 | 16 NEW CITY | Unverified | - | - |
| 20-18-431-002-0000 | 6205 S MARSHFIELD AVE | Owned by City - | RS-3 | 16 WEST ENGLEWOOD | Partially Verified | = | - |
| 20-20-110-012-0000 | 6431 S LAFLIN ST | Owned by City - | RS-3 RS-3 | 16 WEST ENGLEWOOD | Unverified | - | - |
| 20-17-408-044-0000 20-17-125-017-0000 | 1144 W 61ST ST 5808 S LAFLIN ST | Owned by City - Owned by City - | RS-3 RS-3 | 16 ENGLEWOOD 16 WEST ENGLEWOOD | Unverified Unverified | - | - |
| 20-17-125-017-0000 | 6000 S MORGAN ST | Owned by City - | RS-3 | 16 ENGLEWOOD | Unverified | - | |
| 20-17-411-024-0000 | 6645 S WESTERN AVE | Owned by City - | B1-2 | 16 CHICAGO LAWN | Unverified | - | |
| 20-07-410-030-0000 | 5220 S HONORE ST | Owned by City - | RS-3 | 16 NEW CITY | Unverified | - | - |
| 20-18-431-009-0000 | 6225 S MARSHFIELD AVE | Owned by City - | RS-3 | 16 WEST ENGLEWOOD | Unverified | - | - |
| | | | | | | | |
| | | | | | | | |

| 20.07.422.044.0000 | | | | | | | |
|-------------------------------------------------------------------------------------------------------------------------------------------------------------------------------------------------------------------------------------------------------------------------------------------------------------------------------------------------------------------------------------------------------------------------------------------------------------------------------------------------------------------------------------------------------------------------------------------------------------------------------------------------------------------------------------------------------------------------------------------------------------------------------------------------------------------------------------------------------------------|--------------------------------------------------------------------------------------------------------------------------------------------------------------------------------------------------------------------------------------------------------------------------------------------------------------------------------------------------------------------------------------------------------------------------------------------------------------------------------------------------------------------------------------------------------------------------------------------------------------------------------------------------------------------------------------------------------------------------------------------------------------------------------------------------------------------------------------------------------|---------------------------------------------------------------------------------------------------------------------------------------------------------------------------------------------------------------------------------------------------------------------------------------------------------------------------------------------------------------------------------------------------------------------------------------------------------------------------------------------------------------------------------------------------------------------------------------------------------------------------------------------------------------------------------------------------------------------------------------------------------------------------------------------------------------------------------------------|--------------------------------------------------------------|----------------------------------------------------------------------------------------------------------------------------------------------------------------------------------------------------------------------------------------------------------------------------------------------------------------------------------------------------------------------------------------------------------------------------------------------------------------------------------------------------------------------------------------------------------------------------------------------------------------------------------------------------------------------------------------------------------------------------------------------------------------------------------------------------------------------------------------------------------------|----------------------------------------------------------------------------------------------------------------------------------------------------------------------------------------------------------------------------------------------------------------------------------------------------------------------------------------------------------------------------------------------------------------------------------------------------------------------------------------------------------------------------------------------------------------------------------------------------------|----------------------------|-----------------------|
| 20-07-423-011-0000 | 5327 S MARSHFIELD AVE | Owned by City - | RS-3 | 16 NEW CITY | Unverified | - | - |
| 20-17-225-031-0000 | 1100 W 59TH ST | Owned by City - | RS-3 | 16 ENGLEWOOD | Partially Verified | - | - |
| 20-17-313-003-0000 | 6039 S ADA ST | Owned by City - | RS-3 | 16 WEST ENGLEWOOD | Unverified | - | - |
| 20-19-313-012-0000 | 6829 S BELL AVE | Owned by City - | M1-1 | 16 CHICAGO LAWN | Unverified | - | - |
| 20-07-415-010-0000 | 5227 S MARSHFIELD AVE | Owned by City - | RS-3 | 16 NEW CITY | Unverified | - | - |
| 20-07-409-001-0000 | 5201 S WINCHESTER AVE | Owned by City - | RS-3 | 16 NEW CITY | Unverified | - | - |
| 20-18-431-017-0000 20-07-409-008-0000 | 6245 S MARSHFIELD AVE | Owned by City - | RS-3 | 16 WEST ENGLEWOOD 16 NEW CITY | Unverified Unverified | - | - |
| 20-17-401-035-0000 | 5219 S WINCHESTER AVE 5926 S ABERDEEN ST | Owned by City - Owned by City - | RS-3 RS-3 | 16 ENGLEWOOD | Partially Verified | - | - |
| 20-17-401-033-0000 | 5650 S LOOMIS BLVD | Owned by City - | RS-3 | 16 WEST ENGLEWOOD | Unverified | - | - |
| 20-20-210-044-0000 | 6457 S ABERDEEN ST | Owned by City - | RS-3 | 16 ENGLEWOOD | Unverified | _ | _ |
| 20-19-112-030-0000 | 6418 S HOYNE AVE | Owned by City - | RS-3 | 16 WEST ENGLEWOOD | Partially Verified | - | - |
| 20-18-215-032-0000 | 5628 S ASHLAND AVE | Owned by City - | B3-2 | 16 WEST ENGLEWOOD | Unverified | - | - |
| 20-07-403-013-0000 | 5119 S HONORE ST | Owned by City - | RS-3 | 16 NEW CITY | Unverified | - | - |
| 20-07-418-027-0000 | 5308 S HONORE ST | Owned by City - | RS-3 | 16 NEW CITY | Unverified | - | - |
| 20-07-425-037-0000 | 5444 S WOLCOTT AVE | Owned by City - | RT-4 | 16 NEW CITY | Partially Verified | - | - |
| 20-08-300-029-0000 20-20-309-008-0000 | 5120 S JUSTINE ST 6819 S JUSTINE ST | Owned by City - Owned by City - | RS-3 RS-3 | 16 NEW CITY 16 WEST ENGLEWOOD | Unverified Unverified | - | - |
| 20-17-401-045-0000 | 5952 S ABERDEEN ST | Owned by City - | RS-3 | 16 ENGLEWOOD | Unverified | - | _ |
| 20-17-224-020-0000 | 5840 S MAY ST | Owned by City - | M1-1 | 16 ENGLEWOOD | Unverified | - | - |
| 20-08-308-038-0000 | 5248 S JUSTINE ST | Owned by City - | RS-3 | 16 NEW CITY | Unverified | - | - |
| 20-19-313-018-0000 | 2210 W 69TH ST | Owned by City - | M1-1 | 16 CHICAGO LAWN | Unverified | - | - |
| 20-17-227-020-0000 | 5814 S MORGAN ST | Owned by City - | RS-3 | 16 ENGLEWOOD | Unverified | - | - |
| 20-17-418-022-0000 | 6147 S ABERDEEN ST | Owned by City - | RS-3 | 16 ENGLEWOOD | Partially Verified | - | - |
| 20-19-313-008-0000 20-17-210-014-0000 | 6819 S BELL AVE 5635 S ABERDEEN ST | Owned by City - | M1-1 RS-3 | 16 CHICAGO LAWN 16 ENGLEWOOD | Unverified Unverified | - | - |
| 20-17-229-032-0000 | 906 W 59TH ST | Owned by City - Owned by City - | B3-1 | 16 ENGLEWOOD | Unverified | - | - |
| 20-17-403-016-0000 | 5933 S CARPENTER ST | Owned by City - | RS-3 | 16 ENGLEWOOD | Unverified | _ | _ |
| 20-20-211-010-0000 | 6422 S CARPENTER ST | Owned by City - | RS-3 | 16 ENGLEWOOD | Partially Verified | - | - |
| 20-17-224-031-0000 | 5807 S RACINE AVE | Owned by City - | M1-1 | 16 ENGLEWOOD | Unverified | - | - |
| 20-20-317-017-0000 | 6935 S JUSTINE ST | Owned by City - | RS-3 | 16 WEST ENGLEWOOD | Unverified | - | - |
| 20-20-217-007-0000 | 6517 S MAY ST | Owned by City - | RS-3 | 16 ENGLEWOOD | Unverified | - | - |
| 20-18-214-030-0000 | 5616 S MARSHFIELD AVE | Owned by City - | RS-3 | 16 WEST ENGLEWOOD | Unverified | - | - |
| 20-17-109-027-0000 | 5610 S LAFLIN ST | Owned by City - | RS-3 | 16 WEST ENGLEWOOD | Partially Verified | - | - |
| 20-07-400-028-0000 20-19-106-022-0000 | 5126 S WINCHESTER AVE 6343 S HOYNE AVE | Owned by City - Owned by City - | RS-3 RS-3 | 16 NEW CITY 16 WEST ENGLEWOOD | Unverified Partially Verified | - | - |
| 20-07-431-019-0000 | 1624 W GARFIELD BLVD | Owned by City - | B3-2 | 16 NEW CITY | Unverified | - | - |
| 20-07-408-050-0000 | 5259 S DAMEN AVE | Owned by City - | RS-3 | 16 NEW CITY | Unverified | _ | _ |
| 20-07-323-001-0000 | 5401 S SEELEY AVE | Owned by City - | RS-3 | 16 NEW CITY | Unverified | - | - |
| 20-20-202-014-0000 | 6333 S ABERDEEN ST | Owned by City - | RS-3 | 16 ENGLEWOOD | Unverified | - | - |
| 20-17-418-004-0000 | 1049 W 61ST ST | Owned by City - | RS-3 | 16 ENGLEWOOD | Partially Verified | - | - |
| 20-20-115-005-0000 | 6509 S BISHOP ST | Owned by City - | RS-3 | 16 WEST ENGLEWOOD | Unverified | - | - |
| 20-17-101-024-0000 | 5526 S LAFLIN ST | Owned by City - | RS-3 | 16 WEST ENGLEWOOD | Partially Verified | - | - |
| 20-07-409-025-0000 20-19-114-016-0000 | 5202 S WOLCOTT AVE 6443 S SEELEY AVE | Owned by City - Owned by City - | RS-3 RS-3 | 16 NEW CITY 16 WEST ENGLEWOOD | Unverified Unverified | - | - |
| 20-17-211-019-0000 | 1024 W 57TH ST | Owned by City - | RS-3 | 16 ENGLEWOOD | Partially Verified | - | - |
| 20-20-301-012-0000 | 6719 S JUSTINE ST | Owned by City - | RS-3 | 16 WEST ENGLEWOOD | Unverified | - | _ |
| 20-17-312-043-0000 | 1338 W 61ST ST | Owned by City - | RS-3 | 16 WEST ENGLEWOOD | Unverified | - | - |
| 20-20-100-039-0000 | 6306 S JUSTINE ST | Owned by City - | B3-2 | 16 WEST ENGLEWOOD | Partially Verified | - | - |
| 20-20-317-024-0000 | 6953 S JUSTINE ST | Owned by City - | RS-3 | 16 WEST ENGLEWOOD | Unverified | - | - |
| 20-20-210-022-0000 | 6402 S CARPENTER ST | Owned by City - | RS-3 | 16 ENGLEWOOD | Unverified | - | - |
| 20-17-424-013-0000 20-20-301-002-0000 | 6245 S RACINE AVE 1519 W MARQUETTE RD | Owned by City - Owned by City - | C1-1 RS-3 | 16 ENGLEWOOD 16 WEST ENGLEWOOD | Unverified Partially Verified | - | - |
| 20-20-301-002-0000 | 6802 S JUSTINE ST | Owned by City - | RS-3 | 16 WEST ENGLEWOOD | Unverified | - | - |
| 20-17-109-028-0000 | 5612 S LAFLIN ST | Owned by City - | RS-3 | 16 WEST ENGLEWOOD | Unverified | _ | _ |
| 20-17-100-014-0000 | 5516 S JUSTINE ST | Owned by City - | RS-3 | 16 WEST ENGLEWOOD | Partially Verified | - | - |
| 20-07-407-027-0000 | 5120 S ASHLAND AVE | Owned by City - | B3-2 | 16 NEW CITY | Unverified | - | - |
| 20-17-230-026-0000 | 856 W 59TH ST | Owned by City - | C1-1 | 16 ENGLEWOOD | Unverified | - | - |
| 20-17-224-025-0000 | 1148 W 59TH ST | Owned by City - | C1-1 | 16 ENGLEWOOD | Partially Verified | - | - |
| 20-17-301-009-0000 20-08-301-012-0000 | 1505 W 59TH ST | Owned by City - | B3-1 | 16 WEST ENGLEWOOD | Unverified | - | - |
| 20-08-301-012-0000 | 5117 S JUSTINE ST 5524 S BISHOP ST | Owned by City - Owned by City - | RS-3 RS-3 | 16 NEW CITY 16 WEST ENGLEWOOD | Unverified Unverified | - | - |
| 20-17-200-005-0000 | 1145 W GARFIELD BLVD | Owned by City - | B3-2 | 16 ENGLEWOOD | Unverified | - | _ |
| 20-07-306-023-0000 | 5140 S DAMEN AVE | Owned by City - | B3-1 | 16 NEW CITY | Unverified | - | - |
| 20-07-409-047-0000 | 5258 S WOLCOTT AVE | Owned by City - | RS-3 | 16 NEW CITY | Unverified | - | - |
| 20-20-110-027-0000 | 6410 S BISHOP ST | Owned by City - | RS-3 | 16 WEST ENGLEWOOD | Unverified | - | - |
| 20-20-303-011-0000 | 6717 S BISHOP ST | Owned by City - | RS-3 | 16 WEST ENGLEWOOD | Partially Verified | - | - |
| 20-19-313-014-0000 | 6833 S BELL AVE | Owned by City - | M1-1 | 16 CHICAGO LAWN | Unverified | | |
| 20-17-217-028-0000 | | | | AC ENCLEWOOD | University and | - | - |
| 20-07-410-002-0000 | 5702 S ABERDEEN ST | Owned by City - | RS-3 | 16 ENGLEWOOD | Unverified | - - | - |
| 20-07-410-002-0000 20-20-217-032-0000 | 5203 S WOLCOTT AVE | Owned by City - | RS-3 | 16 NEW CITY | Unverified | - - - | - |
| 20-07-410-002-0000 20-20-217-032-0000 20-20-201-035-0000 | | | | | | - | - |
| 20-20-217-032-0000 | 5203 S WOLCOTT AVE 6520 S ABERDEEN ST 6338 S ABERDEEN ST 6528 S ABERDEEN ST | Owned by City - Owned by City - | RS-3 RS-3 | 16 NEW CITY 16 ENGLEWOOD | Unverified Unverified | - - - - | |
| 20-20-217-032-0000 20-20-201-035-0000 20-20-217-035-0000 20-20-108-034-0000 | 5203 S WOLCOTT AVE 6520 S ABERDEEN ST 6338 S ABERDEEN ST 6528 S ABERDEEN ST 6428 S JUSTINE ST | Owned by City - | RS-3 RS-3 RS-3 RS-3 | 16 NEW CITY 16 ENGLEWOOD 16 ENGLEWOOD 16 ENGLEWOOD 16 WEST ENGLEWOOD | Unverified Unverified Unverified Unverified Unverified | - - - - - - | |
| 20-20-217-032-0000 20-20-201-035-0000 20-20-217-035-0000 20-20-108-034-0000 20-17-110-017-0000 | 5203 S WOLCOTT AVE 6520 S ABERDEEN ST 6338 S ABERDEEN ST 6528 S ABERDEEN ST 6428 S JUSTINE ST 5641 S LAFLIN ST | Owned by City - | RS-3 RS-3 RS-3 RS-3 RS-3 | 16 NEW CITY 16 ENGLEWOOD 16 ENGLEWOOD 16 ENGLEWOOD 16 WEST ENGLEWOOD 16 WEST ENGLEWOOD | Unverified Unverified Unverified Unverified Unverified Unverified | | |
| 20-20-217-032-0000 20-20-201-035-0000 20-20-217-035-0000 20-20-108-034-0000 20-17-110-017-0000 20-08-317-013-0000 | 5203 S WOLCOTT AVE 6520 S ABERDEEN ST 6338 S ABERDEEN ST 6528 S ABERDEEN ST 6428 S JUSTINE ST 5641 S LAFLIN ST 5431 S JUSTINE ST | Owned by City - | RS-3 RS-3 RS-3 RS-3 RS-3 RS-3 | 16 NEW CITY 16 ENGLEWOOD 16 ENGLEWOOD 16 ENGLEWOOD 16 WEST ENGLEWOOD 16 WEST ENGLEWOOD 16 WEST ENGLEWOOD | Unverified Unverified Unverified Unverified Unverified Unverified Unverified Unverified | | |
| 20-20-217-032-0000 20-20-201-035-0000 20-20-217-035-0000 20-20-108-034-0000 20-17-110-017-0000 20-08-317-013-0000 20-17-117-005-0000 | 5203 S WOLCOTT AVE 6520 S ABERDEEN ST 6338 S ABERDEEN ST 6528 S ABERDEEN ST 6428 S JUSTINE ST 5641 S LAFLIN ST 5431 S JUSTINE ST 5713 S JUSTINE ST | Owned by City - | RS-3 RS-3 RS-3 RS-3 RS-3 RS-3 RS-3 | 16 NEW CITY 16 ENGLEWOOD 16 ENGLEWOOD 16 ENGLEWOOD 16 WEST ENGLEWOOD 16 WEST ENGLEWOOD 16 NEW CITY 16 WEST ENGLEWOOD | Unverified Unverified Unverified Unverified Unverified Unverified Unverified Unverified | | |
| 20-20-217-032-0000 20-20-201-035-0000 20-20-217-035-0000 20-20-108-034-0000 20-17-110-017-0000 20-08-317-013-0000 20-17-117-005-0000 20-18-431-006-0000 | 5203 S WOLCOTT AVE 6520 S ABERDEEN ST 6338 S ABERDEEN ST 6528 S ABERDEEN ST 6428 S JUSTINE ST 5641 S LAFLIN ST 5431 S JUSTINE ST 5713 S JUSTINE ST 6217 S MARSHFIELD AVE | Owned by City | RS-3 RS-3 RS-3 RS-3 RS-3 RS-3 RS-3 RS-3 | 16 NEW CITY 16 ENGLEWOOD 16 ENGLEWOOD 16 ENGLEWOOD 16 WEST ENGLEWOOD 16 WEST ENGLEWOOD 16 NEW CITY 16 WEST ENGLEWOOD 16 THE CITY 16 WEST ENGLEWOOD | Unverified | | |
| 20-20-217-032-0000 20-20-201-035-0000 20-20-127-035-0000 20-20-108-034-0000 20-17-110-017-0000 20-08-317-013-0000 20-17-417-005-0000 20-18-431-006-0000 20-18-431-006-0000 | 5203 S WOLCOTT AVE 6520 S ABERDEEN ST 6338 S ABERDEEN ST 6528 S ABERDEEN ST 6428 S JUSTINE ST 5641 S LAFLIN ST 5431 S JUSTINE ST 5713 S JUSTINE ST | Owned by City | RS-3 RS-3 RS-3 RS-3 RS-3 RS-3 RS-3 | 16 NEW CITY 16 ENGLEWOOD 16 ENGLEWOOD 16 ENGLEWOOD 16 WEST ENGLEWOOD 16 WEST ENGLEWOOD 16 NEW CITY 16 WEST ENGLEWOOD 16 WEST ENGLEWOOD 16 WEST ENGLEWOOD 16 ENGLEWOOD | Unverified Unverified Unverified Unverified Unverified Unverified Unverified Unverified | | - |
| 20-20-217-032-0000 20-20-201-035-0000 20-20-217-035-0000 20-20-108-034-0000 20-17-110-017-0000 20-08-317-013-0000 20-17-117-005-0000 20-18-431-006-0000 | 5203 S WOLCOTT AVE 6520 S ABERDEEN ST 6338 S ABERDEEN ST 6528 S ABERDEEN ST 6428 S JUSTINE ST 5641 S LAFLIN ST 5431 S JUSTINE ST 5713 S JUSTINE ST 6217 S MARSHFIELD AVE 6038 S MAY ST | Owned by City | RS-3 RS-3 RS-3 RS-3 RS-3 RS-3 RS-3 RS-3 | 16 NEW CITY 16 ENGLEWOOD 16 ENGLEWOOD 16 ENGLEWOOD 16 WEST ENGLEWOOD 16 WEST ENGLEWOOD 16 NEW CITY 16 WEST ENGLEWOOD 16 THE CITY 16 WEST ENGLEWOOD | Unverified Partially Verified | | - |
| 20-20-217-032-0000 20-20-201-035-0000 20-20-127-035-0000 20-20-117-035-0000 20-17-110-017-0000 20-08-317-013-0000 20-17-117-005-0000 20-18-431-006-0000 20-18-498-035-0000 20-19-106-026-0000 20-17-316-041-0000 20-17-316-041-0000 20-17-316-047-0000 | 5203 S WOLCOTT AVE 6520 S ABERDEEN ST 6338 S ABERDEEN ST 6528 S ABERDEEN ST 6428 S JUSTINE ST 5641 S LAFLIN ST 5431 S JUSTINE ST 5713 S JUSTINE ST 6217 S MARSHFIELD AVE 6038 S MAY ST 6353 S HOYNE AVE | Owned by City | RS-3 RS-3 RS-3 RS-3 RS-3 RS-3 RS-3 RS-3 | 16 NEW CITY 16 ENGLEWOOD 16 ENGLEWOOD 16 ENGLEWOOD 16 WEST ENGLEWOOD 16 WEST ENGLEWOOD 16 NEW CITY 16 WEST ENGLEWOOD 16 WEST ENGLEWOOD 16 ENGLEWOOD 16 ENGLEWOOD 16 WEST ENGLEWOOD 16 WEST ENGLEWOOD 16 WEST ENGLEWOOD 16 ENGLEWOOD | Unverified Unverified Unverified Unverified Unverified Unverified Unverified Unverified Unverified Partially Verified Partially Verified Partially Verified Partially Verified | | - |
| 20-20-217-032-0000 20-20-201-035-0000 20-20-17-035-0000 20-20-17-035-0000 20-17-110-017-0000 20-18-317-013-0000 20-17-117-005-0000 20-18-431-006-0000 20-18-431-006-0000 20-17-316-041-0000 20-17-316-041-0000 20-17-316-027-0000 20-19-313-019-0000 | 5203 S WOLCOTT AVE 6520 S ABERDEEN ST 6338 S ABERDEEN ST 6528 S ABERDEEN ST 6428 S JUSTINE ST 5641 S LAFLIN ST 5431 S JUSTINE ST 5713 S JUSTINE ST 6217 S MARSHIELD AVE 6038 S MAY ST 6353 S HOYNE AVE 1542 W 62ND ST 6118 S MAY ST 2208 W 69TH ST | Owned by City | RS-3 RS-3 RS-3 RS-3 RS-3 RS-3 RS-3 RS-3 | 16 NEW CITY 16 ENGLEWOOD 16 ENGLEWOOD 16 WEST ENGLEWOOD 16 CHICAGO LAWN | Unverified Unverified Unverified Unverified Unverified Unverified Unverified Unverified Unverified Partially Verified Partially Verified Partially Verified Unverified Unverified Unverified Unverified Unverified Unverified | | - |
| 20-20-217-032-0000 20-20-201-035-0000 20-20-17-035-0000 20-20-17-035-0000 20-17-110-017-0000 20-18-317-013-0000 20-17-117-005-0000 20-18-431-006-0000 20-17-408-035-0000 20-17-316-041-0000 20-17-416-027-0000 20-17-416-027-0000 20-17-312-005-0000 | 5203 S WOLCOTT AVE 6520 S ABERDEEN ST 6328 S ABERDEEN ST 6528 S ABERDEEN ST 6428 S JUSTINE ST 5641 S LAFLIN ST 5431 S JUSTINE ST 5731 S JUSTINE ST 67217 S MARSHFIELD AVE 6038 S MAY ST 6353 S HOYNE AVE 1542 W 62MD ST 6118 S MAY ST 5228 W 69TH ST 5224 S DAMEN AVE | Owned by City | RS-3 RS-3 RS-3 RS-3 RS-3 RS-3 RS-3 RS-3 | 16 NEW CITY 16 ENGLEWOOD 16 ENGLEWOOD 16 ENGLEWOOD 16 WEST ENGLEWOOD 16 WEST ENGLEWOOD 16 NEW CITY 16 WEST ENGLEWOOD 16 ENGLEWOOD 16 ENGLEWOOD 16 ENGLEWOOD 16 WEST ENGLEWOOD 16 WEST ENGLEWOOD 16 WEST ENGLEWOOD 16 ENGLEWOOD 16 ENGLEWOOD 16 ENGLEWOOD 16 ENGLEWOOD 16 ENGLEWOOD 16 CHICAGO LAWN 16 NEW CITY | Unverified Unverified Unverified Unverified Unverified Unverified Unverified Unverified Unverified Partially Verified Partially Verified Partially Verified Partially Verified Unverified Unverified Unverified Unverified Unverified Unverified | | - - - - - |
| 20-20-217-032-0000 20-20-201-035-0000 20-20-127-035-0000 20-20-17-035-0000 20-17-110-017-0000 20-18-317-013-0000 20-18-431-006-0000 20-18-431-006-0000 20-18-431-006-0000 20-18-408-035-0000 20-19-106-026-0000 20-17-316-041-0000 20-17-316-041-0000 20-17-316-041-0000 20-17-316-041-0000 20-17-316-041-0000 20-17-318-042-0000 | 5203 S WOLCOTT AVE 6520 S ABERDEEN ST 6528 S ABERDEEN ST 6528 S ABERDEEN ST 6528 S ABERDEEN ST 6542 S LAFLIN ST 5431 S JUSTINE ST 5713 S JUSTINE ST 6713 S JUSTINE ST 6217 S MARSHFIELD AVE 6038 S MAY ST 6335 S HOYNE AVE 1542 W 620N ST 6118 S MAY ST 2208 W 69TH ST 2234 S DAMEN AVE 5346 S HONORE ST | Owned by City | RS-3 RS-3 RS-3 RS-3 RS-3 RS-3 RS-3 RS-3 | 16 NEW CITY 16 ENGLEWOOD 16 ENGLEWOOD 16 ENGLEWOOD 16 WEST ENGLEWOOD 16 WEST ENGLEWOOD 16 NEW CITY 16 WEST ENGLEWOOD 16 WEST ENGLEWOOD 16 WEST ENGLEWOOD 16 WEST ENGLEWOOD 16 ENGLEWOOD 16 WEST ENGLEWOOD 16 NEW CITY | Unverified Unverified Unverified Unverified Unverified Unverified Unverified Unverified Unverified Partially Verified Partially Verified Partially Verified Unverified Unverified Unverified Unverified Unverified Unverified | | - |
| 20-20-217-032-0000 20-20-201-035-0000 20-20-17-035-0000 20-20-17-035-0000 20-17-110-017-0000 20-18-431-013-0000 20-17-117-005-0000 20-18-431-006-0000 20-17-408-035-0000 20-19-106-026-0000 20-17-316-041-0000 20-17-316-041-0000 20-17-316-041-0000 20-17-316-041-0000 20-17-318-041-0000 20-17-318-041-0000 20-17-318-041-0000 20-17-318-041-0000 20-07-418-041-0000 | 5203 S WOLCOTT AVE 6520 S ABERDEEN ST 6528 S ABERDEEN ST 6528 S ABERDEEN ST 6428 S JUSTINE ST 5641 S LAFLIN ST 5431 S JUSTINE ST 5713 S JUSTINE ST 6713 S JUSTINE ST 6321 S MARSHFIELD AVE 6038 S MAY ST 6353 S HOYNE AVE 1542 W 62ND ST 6118 S MAY ST 2208 W 69TH ST 5234 S DAMEN AVE 5346 S HONORE ST 5335 S WOLCOTT AVE | Owned by City | RS-3 RS-3 RS-3 RS-3 RS-3 RS-3 RS-3 RS-3 | 16 NEW CITY 16 ENGLEWOOD 16 ENGLEWOOD 16 ENGLEWOOD 16 WEST ENGLEWOOD 16 ENGLEWOOD 17 ENGLEWOOD 18 ENGLEWOOD 19 ENGLEWOOD 19 ENGLEWOOD 10 ENGLEWOOD 11 ENGLEWOOD 11 ENGLEWOOD 12 ENGLEWOOD 13 ENGLEWOOD 14 ENGLEWOOD 15 ENGLEWOOD 16 ENGLEWOOD 17 ENEW CITY 16 NEW CITY | Unverified Partially Verified Partially Verified Partially Verified Unverified Unverified Unverified Unverified Unverified Unverified Unverified | | - - - - - |
| 20-20-217-032-0000 20-20-201-035-0000 20-20-127-035-0000 20-20-17-035-0000 20-17-110-017-0000 20-18-317-013-0000 20-18-431-006-0000 20-18-431-006-0000 20-18-431-006-0000 20-18-408-035-0000 20-19-106-026-0000 20-17-316-041-0000 20-17-316-041-0000 20-17-316-041-0000 20-17-316-041-0000 20-17-316-041-0000 20-17-318-042-0000 | 5203 S WOLCOTT AVE 6520 S ABERDEEN ST 6528 S ABERDEEN ST 6528 S ABERDEEN ST 6528 S ABERDEEN ST 6542 S LAFLIN ST 5431 S JUSTINE ST 5713 S JUSTINE ST 6713 S JUSTINE ST 6217 S MARSHFIELD AVE 6038 S MAY ST 6335 S HOYNE AVE 1542 W 620N ST 6118 S MAY ST 2208 W 69TH ST 2234 S DAMEN AVE 5346 S HONORE ST | Owned by City | RS-3 RS-3 RS-3 RS-3 RS-3 RS-3 RS-3 RS-3 | 16 NEW CITY 16 ENGLEWOOD 16 ENGLEWOOD 16 ENGLEWOOD 16 WEST ENGLEWOOD 16 WEST ENGLEWOOD 16 NEW CITY 16 WEST ENGLEWOOD 16 WEST ENGLEWOOD 16 WEST ENGLEWOOD 16 WEST ENGLEWOOD 16 ENGLEWOOD 16 WEST ENGLEWOOD 16 NEW CITY | Unverified Unverified Unverified Unverified Unverified Unverified Unverified Unverified Unverified Partially Verified Partially Verified Partially Verified Unverified Unverified Unverified Unverified Unverified Unverified | | - - - - - |
| 20-20-217-032-0000 20-20-201-035-0000 20-20-17-035-0000 20-20-17-035-0000 20-18-034-0000 20-17-110-017-0000 20-18-431-006-0000 20-17-110-0000 20-17-106-026-0000 20-17-316-041-0000 20-17-416-027-0000 20-17-316-041-0000 20-17-316-041-0000 20-17-316-041-0000 20-17-316-041-0000 20-17-316-041-0000 20-17-316-041-0000 20-17-316-041-0000 20-17-316-041-0000 20-17-316-041-0000 | 5203 S WOLCOTT AVE 6520 S ABERDEEN ST 6328 S ABERDEEN ST 6528 S ABERDEEN ST 6528 S ABERDEEN ST 6428 S JUSTINE ST 5641 S LAFLIN ST 5431 S JUSTINE ST 5713 S JUSTINE ST 6217 S MARSHFIELD AVE 6038 S MAY ST 6353 S HOYNE AVE 1542 W 62ND ST 6118 S MAY ST 52208 W 69TH ST 5224 S DAMEN AVE 5346 S HONORE ST 5353 S WOLCOTT AVE 5541 S ASHAND AVE | Owned by City | RS-3 RS-3 RS-3 RS-3 RS-3 RS-3 RS-3 RS-3 | 16 NEW CITY 16 ENGLEWOOD 16 ENGLEWOOD 16 ENGLEWOOD 16 WEST ENGLEWOOD 16 WEST ENGLEWOOD 16 NEW CITY 16 WEST ENGLEWOOD 16 ENGLEWOOD 16 ENGLEWOOD 16 WEST ENGLEWOOD 16 WEST ENGLEWOOD 16 WEST ENGLEWOOD 16 NEW CITY 16 NEW CITY 16 NEW CITY 16 NEW CITY 16 WEST ENGLEWOOD | Unverified Unverified Unverified Unverified Unverified Unverified Unverified Unverified Unverified Partially Verified Partially Verified Partially Verified Partially Verified Unverified | | - - - - - |
| 20-20-217-032-0000 20-20-201-035-0000 20-20-127-035-0000 20-20-117-035-0000 20-13-100-0000 20-13-110-017-0000 20-13-131-006-0000 20-17-408-035-0000 20-13-410-040000 20-17-416-041-0000 20-17-316-041-0000 20-17-316-041-0000 20-17-316-041-0000 20-07-312-005-0000 20-07-312-005-0000 20-07-312-005-0000 20-07-313-019-0000 20-07-313-019-0000 20-07-313-019-0000 20-07-313-019-0000 20-07-313-019-0000 20-07-318-019-0000 20-07-318-019-0000 20-07-318-019-0000 20-07-318-019-0000 20-07-318-019-0000 20-07-318-019-0000 | 5203 S WOLCOTT AVE 6520 S ABERDEEN ST 6328 S ABERDEEN ST 6528 S ABERDEEN ST 6428 S JUSTINE ST 5641 S LAFLIN ST 5431 S JUSTINE ST 5713 S JUSTINE ST 67217 S MARSHFIELD AVE 6038 S MAY ST 6353 S HOYNE AVE 1542 W 62ND ST 6118 S MAY ST 5228 W 62TH ST 5234 S DAMEN AVE 5346 S HONORE ST 5353 S WOLCOTT AVE 5730 S RACINE AVE 6745 S PAULINA ST 6518 S HOYNE AVE | Owned by City | RS-3 RS-3 RS-3 RS-3 RS-3 RS-3 RS-3 RS-3 | 16 NEW CITY 16 ENGLEWOOD 16 ENGLEWOOD 16 ENGLEWOOD 16 WEST ENGLEWOOD 16 WEST ENGLEWOOD 16 NEW CITY 16 WEST ENGLEWOOD 16 ENGLEWOOD 16 ENGLEWOOD 16 WEST ENGLEWOOD 16 WEST ENGLEWOOD 16 WEST ENGLEWOOD 16 CHICAGO LAWN 16 NEW CITY 16 NEW CITY 16 NEW CITY 16 NEW CITY 16 WEST ENGLEWOOD | Unverified Unverified Unverified Unverified Unverified Unverified Unverified Unverified Unverified Partially Verified Partially Verified Partially Verified Unverified | | - - - - - |
| 20-20-217-032-0000 20-20-201-035-0000 20-20-127-035-0000 20-20-117-035-0000 20-13-110-017-0000 20-13-110-017-0000 20-13-13-10-13-0000 20-13-431-006-0000 20-13-431-006-0000 20-13-16-026-0000 20-17-316-041-0000 20-17-316-041-0000 20-17-316-041-0000 20-17-312-005-0000 20-07-418-042-0000 20-07-418-042-0000 20-17-123-037-0000 20-17-120-030-0000 20-17-123-037-0000 20-19-19-06-021-0000 20-19-19-06-0000 20-17-123-030-0000 20-17-127-006-0000 | 5203 S WOLCOTT AVE 6520 S ABERDEEN ST 6528 S ABERDEEN ST 6528 S ABERDEEN ST 6528 S ABERDEEN ST 6542 S LAFLIN ST 5431 S JUSTINE ST 5713 S JUSTINE ST 6217 S MARSHFIELD AVE 6038 S MAY ST 6335 S HOYNE AVE 1542 W 6270 S T 6118 S MAY ST 2208 W 6971 S T 2208 W 6971 S T 2334 S DAMEN AVE 5346 S HONORE ST 5333 S WOLCOTT AVE 5541 S ASHLAND AVE 5730 S RACINE AVE 6745 S PAULINA ST 6518 S HOYNE AVE 6745 S PAULINA ST 6518 S HOYNE AVE | Owned by City | RS-3 RS-3 RS-3 RS-3 RS-3 RS-3 RS-3 RS-3 | 16 NEW CITY 16 ENGLEWOOD 16 ENGLEWOOD 16 ENGLEWOOD 16 WEST ENGLEWOOD 16 WEST ENGLEWOOD 16 WEST ENGLEWOOD 16 NEW CITY 16 WEST ENGLEWOOD 16 WEST ENGLEWOOD 16 ENGLEWOOD 16 ENGLEWOOD 16 WEST ENGLEWOOD 16 CHICAGO LAWN 16 NEW CITY 16 NEW CITY 16 NEW CITY 16 NEW CITY 16 WEST ENGLEWOOD | Unverified Partially Verified Partially Verified Partially Verified Unverified | | - - - - - |
| 20-20-217-032-0000 20-20-201-035-0000 20-20-17-035-0000 20-20-108-034-0000 20-17-110-017-0000 20-18-431-006-0000 20-18-431-006-0000 20-18-431-006-0000 20-19-106-026-0000 20-19-313-019-0000 20-19-313-019-0000 20-07-418-021-0000 20-07-418-021-0000 20-17-100-012-0000 20-19-313-019-0000 20-19-313-019-0000 20-19-313-019-0000 20-19-313-019-0000 20-19-313-019-0000 20-19-313-019-0000 20-19-313-019-0000 20-19-313-019-0000 20-19-313-019-0000 20-19-313-019-0000 20-19-313-019-0000 20-19-313-019-0000 20-19-313-019-0000 20-19-313-019-0000 20-19-313-019-0000 20-19-313-019-0000 | 5203 S WOLCOTT AVE 6520 S ABERDEEN ST 6528 S ABERDEEN ST 6528 S ABERDEEN ST 6428 S JUSTINE ST 56413 S LAFLIN ST 54313 S JUSTINE ST 5713 S JUSTINE ST 67217 S MARSHFIELD AVE 6038 S MAY ST 6325 S HOVNE AVE 1542 W 62ND ST 6118 S MAY ST 52208 W 69TH ST 5234 S DAMEN AVE 5346 S HONORE ST 5353 S HOVICOTT AVE 55413 S SHLAND AVE 5730 S RACINE AVE 6745 S PAULINA ST 6518 S HOVNE AVE 6745 S PAULINA ST 6518 S HOVNE AVE 6745 S PAULINA ST 6518 S HOVNE AVE | Owned by City | RS-3 RS-3 RS-3 RS-3 RS-3 RS-3 RS-3 RS-3 | 16 NEW CITY 16 ENGLEWOOD 16 ENGLEWOOD 16 ENGLEWOOD 16 WEST ENGLEWOOD 16 WEST ENGLEWOOD 16 NEW CITY 16 WEST ENGLEWOOD 16 WEST ENGLEWOOD 16 ENGLEWOOD 16 WEST ENGLEWOOD 16 ENGLEWOOD 16 WEST ENGLEWOOD 16 WEST ENGLEWOOD 16 WEST ENGLEWOOD 16 CHICAGO LAWN 16 NEW CITY 16 NEW CITY 16 NEW CITY 16 NEW CITY 16 WEST ENGLEWOOD 16 ENGLEWOOD 16 ENGLEWOOD 16 ENGLEWOOD | Unverified Partially Verified Partially Verified Partially Verified Partially Verified Unverified | | - - - - - |
| 20-2-217-032-0000 20-20-201-035-0000 20-20-127-035-0000 20-20-18-034-0000 20-17-110-017-0000 20-18-317-013-0000 20-17-110-0000 20-18-311-013-0000 20-18-311-013-0000 20-18-311-016-0000 20-18-313-019-0000 20-18-313-019-0000 20-18-313-019-0000 20-07-312-005-0000 20-07-312-005-0000 20-07-312-005-0000 20-18-042-0000 20-18-042-0000 20-18-042-0000 20-18-042-0000 20-18-042-0000 20-18-040-0000 20-18-040-0000 20-18-040-0000 20-18-040-0000 20-18-040-0000 20-18-040-0000 20-18-040-0000 20-18-040-0000 20-18-040-0000 20-18-040-0000 20-18-040-0000 20-18-040-0000 20-18-040-0000 20-18-040-0000 20-18-040-0000 20-18-040-0000 20-18-040-0000 | 5203 S WOLCOTT AVE 6520 S ABERDEEN ST 6328 S ABERDEEN ST 6528 S ABERDEEN ST 6528 S ABERDEEN ST 6428 S JUSTINE ST 5641 S LAFLIN ST 5431 S JUSTINE ST 5713 S JUSTINE ST 6217 S MARSHFIELD AVE 6038 S MAY ST 6353 S HOYNE AVE 1542 W 62ND ST 6118 S MAY ST 52208 W 69TH ST 5224 S DAMEN AVE 5346 S HONORE ST 5353 S WOLCOTT AVE 5541 S ASHLAND AVE 5730 S RACINE AVE 6745 S PAULINA ST 6518 S HOYNE AVE 6215 S CARPENTER ST 6534 S ABERDEEN ST 6534 S ABERDEEN ST 6536 S ABERDEEN ST 6536 S ABERDEEN ST 6528 S LOOMIS BLVD | Owned by City | RS-3 RS-3 RS-3 RS-3 RS-3 RS-3 RS-3 RS-3 | 16 NEW CITY 16 ENGLEWOOD 16 ENGLEWOOD 16 ENGLEWOOD 16 WEST ENGLEWOOD 16 WEST ENGLEWOOD 16 NEW CITY 16 WEST ENGLEWOOD 16 ENGLEWOOD 16 ENGLEWOOD 16 WEST ENGLEWOOD 16 WEST ENGLEWOOD 16 ENGLEWOOD 16 CHICAGO LAWN 16 NEW CITY 16 NEW CITY 16 NEW CITY 16 NEW CITY 16 WEST ENGLEWOOD 16 ENGLEWOOD | Unverified Partially Verified Partially Verified Partially Verified Unverified | | - - - - - |
| 20-20-217-032-0000 20-20-201-035-0000 20-20-127-035-0000 20-20-117-035-0000 20-20-138-034-0000 20-17-110-017-0000 20-18-317-013-0000 20-18-317-013-0000 20-18-31-016-0000 20-18-316-0010 20-17-316-041-0000 20-17-316-041-0000 20-17-316-041-0000 20-17-316-041-0000 20-07-312-005-0000 20-07-418-042-0000 20-07-418-042-0000 20-17-100-012-0000 20-17-100-012-0000 20-17-127-036-0000 20-17-127-036-0000 20-17-328-035-0000 20-17-328-035-0000 20-17-328-035-0000 20-20-01-0000 | 5203 S WOLCOTT AVE 6520 S ABERDEEN ST 6528 S ABERDEEN ST 6528 S ABERDEEN ST 6528 S ABERDEEN ST 6528 S JUSTINE ST 5641 S LAFLIN ST 5431 S JUSTINE ST 5713 S JUSTINE ST 6217 S MARSHFIELD AVE 6038 S MAY ST 6335 S HOYNE AVE 1542 W 620N ST 6118 S MAY ST 2208 W 69TH ST 2208 W 69TH ST 2334 S DAMEN AVE 5346 S HONORE ST 5333 S WOLCOTT AVE 5541 S ASHLAND AVE 5730 S RACINE AVE 6745 S PAULINA ST 6518 S HOYNE AVE 6215 S CARPENTER ST 6534 S ABERDEEN ST 6534 S ABERDEEN ST 6536 S LOOMIS BLVD 6727 S MAY ST | Owned by City | RS-3 RS-3 RS-3 RS-3 RS-3 RS-3 RS-3 RS-3 | 16 NEW CITY 16 ENGLEWOOD 16 ENGLEWOOD 16 ENGLEWOOD 16 WEST ENGLEWOOD 16 WEST ENGLEWOOD 16 WEST ENGLEWOOD 16 NEW CITY 16 WEST ENGLEWOOD 16 WEST ENGLEWOOD 16 ENGLEWOOD 16 WEST ENGLEWOOD 16 WEST ENGLEWOOD 16 CHICAGO LAWN 16 NEW CITY 16 NEW CITY 16 NEW CITY 16 NEW CITY 16 WEST ENGLEWOOD 16 ENGLEWOOD 16 ENGLEWOOD 16 ENGLEWOOD 16 WEST ENGLEWOOD | Unverified Partially Verified Partially Verified Partially Verified Partially Verified Unverified | | - - - - - |
| 20-2-217-032-0000 20-20-201-035-0000 20-20-127-035-0000 20-20-18-034-0000 20-17-110-017-0000 20-18-317-013-0000 20-17-110-0000 20-18-311-013-0000 20-18-311-013-0000 20-18-311-016-0000 20-18-313-019-0000 20-18-313-019-0000 20-18-313-019-0000 20-07-312-005-0000 20-07-312-005-0000 20-07-312-005-0000 20-18-042-0000 20-18-042-0000 20-18-042-0000 20-18-042-0000 20-18-042-0000 20-18-040-0000 20-18-040-0000 20-18-040-0000 20-18-040-0000 20-18-040-0000 20-18-040-0000 20-18-040-0000 20-18-040-0000 20-18-040-0000 20-18-040-0000 20-18-040-0000 20-18-040-0000 20-18-040-0000 20-18-040-0000 20-18-040-0000 20-18-040-0000 20-18-040-0000 | 5203 S WOLCOTT AVE 6520 S ABERDEEN ST 6328 S ABERDEEN ST 6528 S ABERDEEN ST 6528 S ABERDEEN ST 6428 S JUSTINE ST 5641 S LAFLIN ST 5431 S JUSTINE ST 5713 S JUSTINE ST 6217 S MARSHFIELD AVE 6038 S MAY ST 6353 S HOYNE AVE 1542 W 62ND ST 6118 S MAY ST 52208 W 69TH ST 5224 S DAMEN AVE 5346 S HONORE ST 5353 S WOLCOTT AVE 5541 S ASHLAND AVE 5730 S RACINE AVE 6745 S PAULINA ST 6518 S HOYNE AVE 6215 S CARPENTER ST 6534 S ABERDEEN ST 6534 S ABERDEEN ST 6536 S ABERDEEN ST 6536 S ABERDEEN ST 6528 S LOOMIS BLVD | Owned by City | RS-3 RS-3 RS-3 RS-3 RS-3 RS-3 RS-3 RS-3 | 16 NEW CITY 16 ENGLEWOOD 16 ENGLEWOOD 16 ENGLEWOOD 16 WEST ENGLEWOOD 16 WEST ENGLEWOOD 16 NEW CITY 16 WEST ENGLEWOOD 16 ENGLEWOOD 16 ENGLEWOOD 16 WEST ENGLEWOOD 16 WEST ENGLEWOOD 16 ENGLEWOOD 16 CHICAGO LAWN 16 NEW CITY 16 NEW CITY 16 NEW CITY 16 NEW CITY 16 WEST ENGLEWOOD 16 ENGLEWOOD | Unverified Partially Verified Partially Verified Partially Verified Unverified | | - - - - - |
| 20-20-217-032-0000 20-20-201-035-0000 20-20-17-035-0000 20-20-108-034-0000 20-17-110-017-0000 20-18-431-006-0000 20-18-431-006-0000 20-18-431-006-0000 20-19-106-026-0000 20-19-313-019-0000 20-19-313-019-0000 20-07-418-021-0000 20-07-418-021-0000 20-19-313-019-0000 20-19-313-019-0000 20-19-313-019-0000 20-19-313-019-0000 20-19-313-019-0000 20-17-100-012-0000 20-17-107-010-0000 20-17-128-0000 20-17-328-0000 20-17-328-0000 20-17-328-035-0000 20-20-401-012-0000 20-19-10000 20-19-100000 20-19-100000 20-19-1000000000000000000000000000000000 | 5203 S WOLCOTT AVE 6520 S ABERDEEN ST 6528 S ABERDEEN ST 6528 S ABERDEEN ST 6428 S JUSTINE ST 5641 S LAFLIN ST 5431 S JUSTINE ST 5731 S JUSTINE ST 67217 S MARSHFIELD AVE 6038 S MAY ST 6325 S HOYNE AVE 1542 W 62ND ST 6118 S MAY ST 52208 W 69TH ST 5234 S DAMEN AVE 5346 S HONORE ST 5335 S HOYLCOTT AVE 5541 S ASHLAND AVE 5730 S RACINE AVE 6745 S PAULINA ST 6518 S HOYNE AVE 6215 S CARPENTER ST 6534 S ABERDEEN ST 6250 S LOOMIS BLVD 6727 S MAY ST | Owned by City | RS-3 RS-3 RS-3 RS-3 RS-3 RS-3 RS-3 RS-3 | 16 NEW CITY 16 ENGLEWOOD 16 ENGLEWOOD 16 ENGLEWOOD 16 WEST ENGLEWOOD 16 WEST ENGLEWOOD 16 NEW CITY 16 WEST ENGLEWOOD 16 WEST ENGLEWOOD 16 ENGLEWOOD 16 ENGLEWOOD 16 WEST ENGLEWOOD 16 WEST ENGLEWOOD 16 WEST ENGLEWOOD 16 WEST ENGLEWOOD 16 CHICAGO LAWN 16 NEW CITY 16 WEST ENGLEWOOD 16 ENGLEWOOD | Unverified Partially Verified Partially Verified Partially Verified Unverified | | - - - - - |
| 20-2-217-032-0000 20-20-217-035-0000 20-20-127-035-0000 20-20-17-035-0000 20-17-110-017-0000 20-18-0317-013-0000 20-17-110-017-0000 20-18-017-018-0000 20-18-018-018-0000 20-18-018-018-0000 20-18-018-018-0000 20-18-018-018-018-0000 20-18-018-018-018-0000 20-18-018-018-018-0000 20-07-312-005-0000 20-07-312-005-0000 20-07-312-005-0000 20-18-018-018-018-018-018-018-018-018-018 | 5203 S WOLCOTT AVE 6520 S ABERDEEN ST 6528 S ABERDEEN ST 6528 S ABERDEEN ST 6428 S JUSTINE ST 5641 S LAFLIN ST 5431 S JUSTINE ST 5731 S JUSTINE ST 67217 S MARSHFIELD AVE 6038 S MAY ST 6323 S HOYNE AVE 1542 W 62ND ST 6118 S MAY ST 52208 W 69TH ST 5234 S DAMEN AVE 5346 S HONORE ST 5353 S WOLCOTT AVE 5541 S ASHLAND AVE 5730 S RACINE AVE 6745 S PAULINA ST 6518 S HOYNE AVE 6215 S CARPENTER ST 6526 S LOOMIS BLVD 6727 S MAY ST 6613 HAMILTON AVE 5745 S THROOP ST 66337 S CARPENTER ST 66337 S CARPENTER ST 5634 S ABERDEEN ST 6625 S THROOP ST 66337 S CARPENTER ST 56335 S CARPENTER ST 56335 S CARPENTER ST 56337 S CARPENTER ST | Owned by City | RS-3 RS-3 RS-3 RS-3 RS-3 RS-3 RS-3 RS-3 | 16 NEW CITY 16 ENGLEWOOD 16 ENGLEWOOD 16 ENGLEWOOD 16 WEST ENGLEWOOD 16 WEST ENGLEWOOD 16 WEST ENGLEWOOD 16 NEW CITY 16 WEST ENGLEWOOD 16 ENGLEWOOD 16 ENGLEWOOD 16 ENGLEWOOD 16 WEST ENGLEWOOD 16 ENGLEWOOD 16 ENGLEWOOD 16 ENGLEWOOD 16 WEST ENGLEWOOD 16 MEST ENGLEWOOD 16 ENGLEWOOD 16 ENGLEWOOD 16 ENGLEWOOD 16 ENGLEWOOD 16 ENGLEWOOD 16 ENGLEWOOD | Unverified Partially Verified Partially Verified Partially Verified Partially Verified Unverified | | - - - - - |
| 20-2-217-032-0000 20-20-217-035-0000 20-20-127-035-0000 20-20-17-035-0000 20-17-110-017-0000 20-18-0317-013-0000 20-17-110-017-0000 20-18-017-018-0000 20-18-018-018-0000 20-18-018-018-0000 20-18-018-018-0000 20-18-018-018-018-0000 20-18-018-018-018-0000 20-18-018-018-018-0000 20-18-018-018-018-0000 20-07-018-018-018-018-018-018-018-018-018-018 | 5203 S WOLCOTT AVE 6520 S ABERDEEN ST 6338 S ABERDEEN ST 6528 S ABERDEEN ST 6528 S ABERDEEN ST 6428 S JUSTINE ST 5641 S LAFLIN ST 5431 S JUSTINE ST 5713 S JUSTINE ST 6217 S MARSHFIELD AVE 6038 S MAY ST 6353 S HOYNE AVE 1542 W 62ND ST 6118 S MAY ST 2208 W 69TH ST 5234 S DAMEN AVE 5346 S HONORE ST 5353 S WOLCOTT AVE 5541 S ASHLAND AVE 5730 S RACINE AVE 67745 S PAULINA ST 6518 S HOYNE AVE 6215 S CARPENTER ST 6534 S ABERDEEN ST 6250 S LOOMIS BLVD 6727 S MAY ST 6641 S HAMILTON AVE 5745 S THROOP ST 6337 S CARPENTER ST 6534 S HONORE ST 6337 S CARPENTER ST 6534 S ABERDEEN ST 6250 S LOOMIS BLVD 6727 S MAY ST 6641 S HAMILTON AVE 5745 S THROOP ST 6337 S CARPENTER ST 5224 S WINCHESTER AVE 5224 S WOLCOTT AVE | Owned by City | RS-3 RS-3 RS-3 RS-3 RS-3 RS-3 RS-3 RS-3 | 16 NEW CITY 16 ENGLEWOOD 16 ENGLEWOOD 16 ENGLEWOOD 16 WEST ENGLEWOOD 16 WEST ENGLEWOOD 16 NEW CITY 16 WEST ENGLEWOOD 16 NEW CITY 16 WEST ENGLEWOOD 16 ENGLEWOOD 16 ENGLEWOOD 16 WEST ENGLEWOOD 16 ENGLEWOOD 16 CHICAGO LAWN 16 NEW CITY 16 WEST ENGLEWOOD 16 ENGLEWOOD 16 ENGLEWOOD 16 ENGLEWOOD 16 WEST ENGLEWOOD 16 WEST ENGLEWOOD 16 ENGLEWOOD 16 WEST ENGLEWOOD 16 ENGLEWOOD 16 ENGLEWOOD 16 NEW CITY 16 NEW CITY | Unverified Partially Verified Partially Verified Partially Verified Partially Verified Unverified | | - - - - - |
| 20-20-217-032-0000 20-20-201-035-0000 20-20-10-305-0000 20-20-108-034-0000 20-17-110-017-0000 20-18-317-013-0000 20-17-110-017-0000 20-18-317-013-0000 20-18-31-006-0000 20-18-316-006-0000 20-17-316-041-0000 20-17-316-041-0000 20-17-316-041-0000 20-17-316-041-0000 20-17-312-005-0000 20-07-312-005-0000 20-07-312-005-0000 20-17-100-012-0000 20-17-100-012-0000 20-17-100-012-0000 20-17-120-017-0000 20-17-120-017-0000 20-17-120-017-0000 20-17-120-017-0000 20-17-120-017-0000 20-17-120-017-0000 20-17-122-017-0000 20-17-122-017-0000 20-17-122-017-0000 20-17-122-017-0000 20-17-122-017-0000 20-17-122-017-0000 20-17-122-017-0000 20-17-122-017-0000 20-17-122-017-0000 20-17-122-017-0000 20-17-122-017-0000 20-17-122-017-0000 20-17-122-017-0000 20-17-122-017-0000 20-17-409-018-0000 20-07-409-018-0000 20-07-409-034-0000 20-18-207-029-0000 | 5203 S WOLCOTT AVE 6520 S ABERDEEN ST 6528 S ABERDEEN ST 6528 S ABERDEEN ST 6528 S ABERDEEN ST 6428 S JUSTINE ST 5641 S LAFLIN ST 5431 S JUSTINE ST 5731 S JUSTINE ST 6217 S MARSHFIELD AVE 6038 S MAY ST 6227 S MARSHFIELD AVE 6038 S MAY ST 6323 S HOVNE AVE 1542 W 62ND ST 6118 S MAY ST 5224 S DAMEN AVE 5345 S HONORE ST 5234 S DAMEN AVE 5345 S HONORE ST 5353 S WOLCOTT AVE 5541 S ASHLAND AVE 5740 S RACINE AVE 6745 S PAULINA ST 6518 S HOVNE AVE 6745 S TAROPENTER ST 6534 S ABERDEEN ST 6250 S LOOMIS BLVD 6727 S MAY ST 6641 S HAMILTON AVE 5745 S THROOP ST 6337 S CARPENTER ST 5233 S WINCHESTER AVE 5245 S WOLCOTT AVE 5545 S WOLCOTT AVE 5545 S WOLCOTT AVE 5545 S WINCHESTER AVE 5245 S WINCHESTER AVE 5245 S WINCHESTER AVE | Owned by City | RS-3 RS-3 RS-3 RS-3 RS-3 RS-3 RS-3 RS-3 | 16 NEW CITY 16 ENGLEWOOD 16 ENGLEWOOD 16 ENGLEWOOD 16 WEST ENGLEWOOD 16 WEST ENGLEWOOD 16 WEST ENGLEWOOD 16 NEW CITY 16 WEST ENGLEWOOD 16 ENGLEWOOD 16 ENGLEWOOD 16 ENGLEWOOD 16 WEST ENGLEWOOD 16 WEST ENGLEWOOD 16 WEST ENGLEWOOD 16 ENGLEWOOD 16 CHICAGO LAWN 16 NEW CITY 16 NEW CITY 16 NEW CITY 16 WEST ENGLEWOOD 16 ENGLEWOOD 16 ENGLEWOOD 16 ENGLEWOOD 16 WEST ENGLEWOOD 16 NEST ENGLEWOOD 16 NEW CITY 16 WEST ENGLEWOOD | Unverified Partially Verified Partially Verified Partially Verified Unverified | | - - - - - |
| 20-2-217-032-0000 20-20-217-035-0000 20-20-127-035-0000 20-20-17-035-0000 20-17-110-017-0000 20-18-0317-013-0000 20-17-110-017-0000 20-18-017-018-0000 20-18-018-018-0000 20-18-018-018-0000 20-18-018-018-0000 20-18-018-018-018-0000 20-18-018-018-018-0000 20-18-018-018-018-0000 20-18-018-018-018-0000 20-07-018-018-018-018-018-018-018-018-018-018 | 5203 S WOLCOTT AVE 6520 S ABERDEEN ST 6338 S ABERDEEN ST 6528 S ABERDEEN ST 6528 S ABERDEEN ST 6428 S JUSTINE ST 5641 S LAFLIN ST 5431 S JUSTINE ST 5713 S JUSTINE ST 6217 S MARSHFIELD AVE 6038 S MAY ST 6353 S HOYNE AVE 1542 W 62ND ST 6118 S MAY ST 2208 W 69TH ST 5234 S DAMEN AVE 5346 S HONORE ST 5353 S WOLCOTT AVE 5541 S ASHLAND AVE 5730 S RACINE AVE 67745 S PAULINA ST 6518 S HOYNE AVE 6215 S CARPENTER ST 6534 S ABERDEEN ST 6250 S LOOMIS BLVD 6727 S MAY ST 6641 S HAMILTON AVE 5745 S THROOP ST 6337 S CARPENTER ST 6534 S HONORE ST 6337 S CARPENTER ST 6534 S ABERDEEN ST 6250 S LOOMIS BLVD 6727 S MAY ST 6641 S HAMILTON AVE 5745 S THROOP ST 6337 S CARPENTER ST 5224 S WINCHESTER AVE 5224 S WOLCOTT AVE | Owned by City | RS-3 RS-3 RS-3 RS-3 RS-3 RS-3 RS-3 RS-3 | 16 NEW CITY 16 ENGLEWOOD 16 ENGLEWOOD 16 ENGLEWOOD 16 WEST ENGLEWOOD 16 WEST ENGLEWOOD 16 NEW CITY 16 WEST ENGLEWOOD 16 NEW CITY 16 WEST ENGLEWOOD 16 ENGLEWOOD 16 ENGLEWOOD 16 WEST ENGLEWOOD 16 ENGLEWOOD 16 CHICAGO LAWN 16 NEW CITY 16 WEST ENGLEWOOD 16 ENGLEWOOD 16 ENGLEWOOD 16 ENGLEWOOD 16 WEST ENGLEWOOD 16 WEST ENGLEWOOD 16 ENGLEWOOD 16 WEST ENGLEWOOD 16 ENGLEWOOD 16 ENGLEWOOD 16 NEW CITY 16 NEW CITY | Unverified Partially Verified Partially Verified Partially Verified Partially Verified Unverified | | - - - - - |

| 20-17-129-006-0000 | 5815 S ADA ST | Owned by City - | RS-3 | 16 WEST ENGLEWOOD | Unverified | - |
|------------------------------------------|------------------------------------------|------------------------------------|----------------|------------------------------------------------|------------------------------------------|--------------|
| 20-07-417-011-0000 | 5327 S WINCHESTER AVE | Owned by City - | RS-3 | 16 NEW CITY | Unverified | - |
| 20-08-313-002-0000 | 5305 S JUSTINE ST | Owned by City - | B1-1 | 16 NEW CITY | Unverified | - |
| 20-17-402-009-0000 | 1039 W 59TH ST | Owned by City - | B3-1 | 16 ENGLEWOOD | Unverified | - |
| 20-17-105-013-0000 20-17-209-043-0000 | 5527 S ADA ST 5650 S ABERDEEN ST | Owned by City - Owned by City - | RS-3 RS-3 | 16 WEST ENGLEWOOD 16 ENGLEWOOD | Partially Verified Unverified | - |
| 20-17-324-010-0000 | 6159 S ELIZABETH ST | Owned by City - | RS-3 | 16 WEST ENGLEWOOD | Unverified | - |
| 20-17-123-042-0000 | 5752 S RACINE AVE | Owned by City - | B1-1 | 16 WEST ENGLEWOOD | Unverified | - |
| 20-17-326-002-0000 | 6203 S JUSTINE ST | Owned by City - | RS-3 | 16 WEST ENGLEWOOD | Unverified | |
| 20-17-423-067-0000 | 807 W 61ST ST | Owned by City - | B2-2 | 16 ENGLEWOOD | Unverified | - |
| 20-07-409-042-0000 | 5244 S WOLCOTT AVE | Owned by City - | RS-3 | 16 NEW CITY | Unverified | - |
| 20-20-224-019-0000 20-17-416-004-0000 | 6612 S MAY ST 6111 S RACINE AVE | Owned by City - Owned by City - | RS-3 RS-3 | 16 ENGLEWOOD 16 ENGLEWOOD | Unverified Partially Verified | - |
| 20-20-111-014-0000 | 6433 S BISHOP ST | Owned by City - | RS-3 | 16 WEST ENGLEWOOD | Unverified | |
| 20-20-201-012-0000 | 6323 S MAY ST | Owned by City - | RS-3 | 16 ENGLEWOOD | Unverified | - |
| 20-17-109-020-0000 | 5651 S JUSTINE ST | Owned by City - | RS-3 | 16 WEST ENGLEWOOD | Unverified | - |
| 20-17-416-029-0000 | 6124 S MAY ST | Owned by City - | RS-3 | 16 ENGLEWOOD | Partially Verified | - |
| 20-17-101-029-0000 | 5538 S LAFLIN ST | Owned by City - | RS-3 | 16 WEST ENGLEWOOD | Partially Verified | |
| 20-07-409-024-0000 | 5200 S WOLCOTT AVE | Owned by City - | RS-3 | 16 NEW CITY | Unverified | - |
| 20-07-414-006-0000 20-17-205-008-0000 | 5215 S PAULINA ST 5515 S SANGAMON ST | Owned by City - Owned by City - | RS-3 RT-4 | 16 NEW CITY 16 ENGLEWOOD | Unverified Partially Verified | - |
| 20-17-103-011-0000 | 5523 S BISHOP ST | Owned by City - | RS-3 | 16 WEST ENGLEWOOD | Unverified | |
| 20-07-409-032-0000 | 5220 S WOLCOTT AVE | Owned by City - | RS-3 | 16 NEW CITY | Unverified | - |
| 20-17-218-014-0000 | 5731 S ABERDEEN ST | Owned by City - | RS-3 | 16 ENGLEWOOD | Partially Verified | - |
| 20-19-313-011-0000 | 6827 S BELL AVE | Owned by City - | M1-1 | 16 CHICAGO LAWN | Unverified | - |
| 20-17-400-040-0000 | 5942 S MAY ST | Owned by City - | RS-3 | 16 ENGLEWOOD | Unverified | - |
| 20-20-200-010-0000 20-07-423-029-0000 | 6319 S RACINE AVE 5310 S ASHLAND AVE | Owned by City - Owned by City - | RT-4 C1-2 | 16 ENGLEWOOD 16 NEW CITY | Unverified Unverified | - |
| 20-07-423-030-0000 | 5312 S ASHLAND AVE | Owned by City - | C1-2 | 16 NEW CITY | Unverified | |
| 20-17-115-025-0000 | 5600 S RACINE AVE | Owned by City - | B1-1 | 16 WEST ENGLEWOOD | Unverified | _ |
| 20-17-419-036-0000 | 6138 S MORGAN ST | Owned by City - | RS-3 | 16 ENGLEWOOD | Unverified | - |
| 20-08-308-001-0000 | 5201 S ASHLAND AVE | Owned by City - | C1-2 | 16 NEW CITY | Unverified | |
| 20-17-114-030-0000 | 5612 S ELIZABETH ST | Owned by City - | RS-3 | 16 WEST ENGLEWOOD | Partially Verified | - |
| 20-07-409-030-0000 | 5216 S WOLCOTT AVE | Owned by City - | RS-3 | 16 NEW CITY | Unverified | - |
| 20-09-328-011-0000 20-07-425-017-0000 | 727 W 60TH PL 5441 S WINCHESTER AVE | Owned by City - Owned by City - | RS-3 RS-3 | 16 ENGLEWOOD 16 NEW CITY | Unverified Unverified | - |
| 20-17-418-044-0000 | 6158 S CARPENTER ST | Owned by City - | RS-3 | 16 ENGLEWOOD | Unverified | |
| 20-19-313-009-0000 | 6821 S BELL AVE | Owned by City - | M1-1 | 16 CHICAGO LAWN | Unverified | _ |
| 20-19-402-029-0000 | 6714 S HONORE ST | Owned by City - | RS-3 | 16 WEST ENGLEWOOD | Unverified | - |
| 20-20-115-003-0000 | 1415 W 65TH ST | Owned by City - | RS-3 | 16 WEST ENGLEWOOD | Unverified | - |
| 20-20-201-030-0000 | 6322 S ABERDEEN ST | Owned by City - | RS-3 | 16 ENGLEWOOD | Partially Verified | - |
| 20-07-411-024-0000 | 5206 S WOOD ST | Owned by City - | RS-3 | 16 NEW CITY | Unverified | - |
| 20-17-329-034-0000 20-17-403-043-0000 | 1348 W 63RD ST 5958 S MORGAN ST | Owned by City - Owned by City - | PD 911 RS-3 | 16 WEST ENGLEWOOD 16 ENGLEWOOD | Unverified | - |
| 20-17-218-012-0000 | 5727 S ABERDEEN ST | Owned by City - Owned by City - | RS-3 | 16 ENGLEWOOD | Partially Verified Partially Verified | |
| 20-17-225-021-0000 | 5840 S ABERDEEN ST | Owned by City - | M1-1 | 16 ENGLEWOOD | Unverified | - |
| 20-19-124-001-0000 | 6601 S CLAREMONT AVE | Owned by City - | RS-2 | 16 CHICAGO LAWN | Unverified | |
| 20-17-219-031-0000 | 5714 S MORGAN ST | Owned by City - | RS-3 | 16 ENGLEWOOD | Unverified | - |
| 20-07-430-035-0000 | 5438 S MARSHFIELD AVE | Owned by City - | RS-3 | 16 NEW CITY | Unverified | - |
| 20-17-318-033-0000 20-20-202-026-0000 | 1456 W 62ND ST 6326 S CARPENTER ST | Owned by City - Owned by City - | RS-3 RS-3 | 16 WEST ENGLEWOOD 16 ENGLEWOOD | Partially Verified Unverified | - |
| 20-17-126-033-0000 | 1436 W 59TH ST | Owned by City - | M1-1 | 16 WEST ENGLEWOOD | Unverified | |
| 20-20-400-012-0000 | 6727 S RACINE AVE | Owned by City - | RS-3 | 16 ENGLEWOOD | Unverified | - |
| 20-20-209-005-0000 | 6415 S MAY ST | Owned by City - | RS-3 | 16 ENGLEWOOD | Unverified | - |
| 20-18-431-004-0000 | 6209 S MARSHFIELD AVE | Owned by City - | RS-3 | 16 WEST ENGLEWOOD | Unverified | - |
| 20-17-317-051-0000 | 1502 W 62ND ST | Owned by City - | RS-3 | 16 WEST ENGLEWOOD | Partially Verified | |
| 20-07-418-028-0000 20-20-209-021-0000 | 5310 S HONORE ST 6459 S MAY ST | Owned by City - | RS-3 RS-3 | 16 NEW CITY 16 ENGLEWOOD | Unverified Unverified | - |
| 20-17-426-002-0000 | 6205 S ABERDEEN ST | Owned by City - Owned by City - | RS-3 | 16 ENGLEWOOD | Unverified | |
| 20-20-112-044-0000 | 6550 S JUSTINE ST | Owned by City - | RS-3 | 16 WEST ENGLEWOOD | Unverified | - |
| 20-07-415-031-0000 | 5224 S ASHLAND AVE | Owned by City - | C1-2 | 16 NEW CITY | Partially Verified | - |
| 20-17-227-034-0000 | 1014 W 59TH ST | Owned by City - | B3-1 | 16 ENGLEWOOD | Unverified | - |
| 20-07-424-034-0000 | 5448 S WINCHESTER AVE | Owned by City - | RT-4 | 16 NEW CITY | Partially Verified | - |
| 20-17-417-028-0000 20-17-122-004-0000 | 6128 S ABERDEEN ST 5711 S THROOP ST | Owned by City - Owned by City - | RS-3 RS-3 | 16 ENGLEWOOD 16 WEST ENGLEWOOD | Unverified Unverified | - |
| 20-17-122-004-0000 | 5723 S MAY ST | Owned by City - | RS-3 | 16 ENGLEWOOD | Partially Verified | |
| 20-29-430-031-0000 | 840 W 79TH ST | Owned by City - | B1-2 | 17 AUBURN GRESHAM | Unverified | _ |
| 20-33-100-025-0000 | 7922 S EMERALD AVE | Owned by City - | B1-2 | 17 AUBURN GRESHAM | Verified | 12/27/1978 - |
| 20-28-318-018-0000 | 7741 S FIELDING AVE | Owned by City - | RT-4 | 17 GREATER GRAND CROSSING | Unverified | - |
| 20-29-415-026-0000 | 7634 S HALSTED ST | Owned by City - | B1-2 | 17 AUBURN GRESHAM | Unverified | |
| 20-29-420-001-0000 20-29-423-026-0000 | 7701 S MORGAN ST 7728 S HALSTED ST | Owned by City - Owned by City - | RS-3 B3-1 | 17 AUBURN GRESHAM 17 AUBURN GRESHAM | Unverified Unverified | - |
| 20-29-423-026-0000 | 7720 S EGGLESTON AVE | Owned by City - | RT-4 | 17 GREATER GRAND CROSSING | Unverified | |
| 20-28-321-001-0000 | 7801 S HALSTED ST | Owned by City - | B1-3 | 17 AUBURN GRESHAM | Partially Verified | 6/18/2002 - |
| 20-28-321-002-0000 | 7805 S HALSTED ST | Owned by City - | B1-3 | 17 AUBURN GRESHAM | Verified | 1/7/1999 - |
| 20-32-103-008-0000 | 1401 W 79TH ST | Owned by City - | B1-2 | 17 AUBURN GRESHAM | Verified | 8/16/1999 - |
| 20-32-104-006-0000 | 1343 W 79TH ST | Owned by City - | B1-2 | 17 AUBURN GRESHAM | Verified | 5/13/1999 - |
| 20-32-105-001-0000 20-32-105-005-0000 | 1323 W 79TH ST 1301 W 79TH ST | Owned by City - Owned by City - | B1-2 B1-1 | 17 AUBURN GRESHAM 17 AUBURN GRESHAM | Unverified Unverified | - |
| 20-30-215-041-0000 | 7242 S ASHLAND AVE | Owned by City - | C2-2 | 17 WEST ENGLEWOOD | Unverified | |
| 20-28-314-018-0000 | 7708 S EMERALD AVE | Owned by City - | RS-3 | 17 AUBURN GRESHAM | Unverified | - |
| 20-28-407-006-0000 | 7631 S STEWART AVE | Owned by City - | RT-4 | 17 GREATER GRAND CROSSING | Unverified | |
| 20-32-202-001-0000 | 1059 W 79TH ST | Owned by City - | RM-6 | 17 AUBURN GRESHAM | Unverified | - |
| 20-20-315-028-0000 | 6820 S RACINE AVE | Owned by City - | B1-1 | 17 WEST ENGLEWOOD | Unverified | - |
| 20-20-325-039-0000 20-29-126-023-0000 | 1512 W 71ST ST 1452 W 74TH ST | Owned by City - Owned by City - | RS-3 RS-2 | 17 WEST ENGLEWOOD 17 WEST ENGLEWOOD | Partially Verified Verified | 10/20/1994 - |
| 20-19-417-019-0000 | 6951 S WINCHESTER AVE | Owned by City - | RS-3 | 17 WEST ENGLEWOOD | Verified | 8/10/1983 - |
| 20-29-423-025-0000 | 7754 S HALSTED ST | Owned by City - | B3-1 | 17 AUBURN GRESHAM | Verified | 7/31/1992 - |
| 20-29-304-017-0000 | 7657 S ASHLAND AVE | Owned by City - | B3-1 | 17 AUBURN GRESHAM | Verified | 1/15/2004 - |
| 20-19-424-036-0000 | 7026 S WINCHESTER AVE | Owned by City - | RS-3 | 17 WEST ENGLEWOOD | Verified | 3/25/1996 - |
| 20-28-318-009-0000 | 7717 S FIELDING AVE | Owned by City - | RT-4 | 17 GREATER GRAND CROSSING | Unverified | - |
| 20-28-318-013-0000 20-29-408-012-0000 | 7731 S FIELDING AVE 7637 S RACINE AVE | Owned by City - Owned by City - | RT-4 | 17 GREATER GRAND CROSSING 17 AUBURN GRESHAM | Unverified Unverified | - |
| 20-29-408-012-0000 | 7717 S NORMAL AVE | Owned by City - | B1-1 RT-4 | 17 GREATER GRAND CROSSING | Unverified | |
| 20-28-319-017-0000 | 7759 S NORMAL AVE | Owned by City - | RT-4 | 17 GREATER GRAND CROSSING | Unverified | - |
| 20-28-321-003-0000 | 7807 S HALSTED ST | Owned by City - | B1-3 | 17 AUBURN GRESHAM | Partially Verified | 3/26/2002 - |
| 20-32-202-002-0000 | 1057 W 79TH ST | Owned by City - | RM-6 | 17 AUBURN GRESHAM | Unverified | - |
| 20-31-203-025-0000 | 7914 S WOOD ST | Owned by City - | RT-4 | 17 AUBURN GRESHAM | Unverified | - |
| 20-20-310-048-0000 20-19-413-039-0000 | 6820 S BISHOP ST 1714 W 69TH ST | Owned by City - Owned by City - | RS-3 RS-3 | 17 WEST ENGLEWOOD 17 WEST ENGLEWOOD | Unverified Unverified | ÷ . |
| 20-19-413-039-0000 | 1714 W 691H ST 1801 W 69TH ST | Owned by City - | RS-3 | 17 WEST ENGLEWOOD 17 WEST ENGLEWOOD | Unverified | |
| | • | 9 - 9 | | | | |

| 20-19-422-032-0000 20-19-424-041-0000 20-29-321-031-0000 | | | | | | |
|----------------------------------------------------------------------------------------------------------------------------------------------------------------------------------------------------------------------------------------------------------------------------------------------------------------------------------------------------------------------------------------------------------------------------------------------------------------------------------------------------------------------------------------------------------------------------------------------------------------------------------------------------------------------------------------------------------------------------------------------------------------------------------------------------------------------------------------------------------------------------------------------------------------------------------------------------------------------------------------------------------------------------------------------------------------------------------------------------------------------------------------------------------------------------------------------------------------------------------------------------------------------------------------------------------------------------------------------------------------------------------------------------------------------------------------------------------------------------------------------------------------------------------------------------------------------------------------------------------------------------------------------------------------------------------------------------------------------------------------------------------------------------------------------------------------------------------------------------------------------------------------------------------------------------|--------------------------------------------------------------------------------------------------------------------------------------------------------------------------------------------------------------------------------------------------------------------------------------------------------------------------------------------------------------------------------------------------------------------------------------------------------------------------------------------------------------------------------------------------------------------------------------------------------------------------------------------------------------------------------------------------------------------------------------------------------------------------------------------------------------------------------------------------------------------------------------------------------------------------------------------------------------------------------------------------------------------------------------------------------------------------------------------------------------------------------------------------------------------------------------------------------------------------------------------------------------------------------------------------------------------------------------------------------------------------------------------------------------------------------------------------------------------------------------------------------------------------------------------------------------------------------------------------------------------------------------------------------------------------------------------------------------------------------------------------------------------------------------------------------------------------------------------------------------------------------------------------------------------------------------------------------------------------------------------------------------------------------------------------------------------------------------------------------------------------------|---------------------------------------------------------------------------------------------------------------------------------------------------------------------------------------------------------------------------------------------------------------------------------------------------------------------------------------------------------------------------------------------------------------------------------------------------------------------------------------------------------------------------------------------------------------------------------------------------------------------------------------------------------------------------------------------------------------------------------------------------------------------------------------------------------------------------------------------------------------------------------------------------------------------------------------------------------------------------------------------------------------------------------------------------------------------------------------------------------------------------------------------------------------------------------------------------------------------------------------------------------------------------------------------------------------------------|----------------------------------------------------------------------------------------------------------------------------------------------------------------------------------------------------------------------------------------------------------------------------------------------|--------------------------------------------------------------------------------------------------------------------------------------------------------------------------------------------------------------------------------------------------------------------------------------------------------------------------------------------------------------------------------------------------------------------------------------------------------------------------------------------------------------------------------------------------------------------------------------------------------------------------------------------------------------------------------------------------------------------------------------------------------------------------------------------------------------------------------------------------------------------------------------------------------------------------------------------------------------------------------------------------------------------------------------------------------------------------------------------------------------------------------------------------------------------------------------------------------------------------------------------------------------------------------------------------------------------------------------------------------------------------------------------------------------------------------------------------------------------------------------------------------------------------------------------------------------------------------------------------------------------------------------------------------------------------------------------------------------------------------------------------------------------------------------------------------------------------------------------------------------------------------------------------------------------------------------------------------------------------------------------------------------------------------------------------------------------------------------------------------------------------------|---------------------------------------------------------------------------------------------------------------------------------------------------------------------------------------------------------------------------------------------------------------------------------------------------------------------------------------------------------------------------------------------------------------------------------------------------------------------------------------------------------------------------------------------------------------------------------------------------------------------------------------------------------------------------------------------------------------------------------------------------------------------------------------------------------------------------------------------|------------------------------|
| 20-29-321-031-0000 | 6924 S MARSHFIELD AVE | Owned by City - | RS-3 | 17 WEST ENGLEWOOD | Unverified - | |
| | 7040 S WINCHESTER AVE | Owned by City - | RS-3 | 17 WEST ENGLEWOOD | Unverified - | |
| 20 20 224 022 0000 | 7840 S THROOP ST | Owned by City - | RS-3 | 17 AUBURN GRESHAM | Unverified - | |
| 20-30-224-032-0000 20-29-315-016-0000 | 1635 W 74TH ST 7749 S ADA ST | Owned by City - | M2-2 RS-3 | 17 WEST ENGLEWOOD 17 AUBURN GRESHAM | Verified Unverified | 4/1/2002 - |
| 20-29-313-016-0000 | 7411 S PEORIA ST | Owned by City - Owned by City - | RS-3 | 17 ENGLEWOOD | Verified | 1/13/1995 - |
| 20-28-318-003-0000 | 7705 S FIELDING AVE | Owned by City - | RT-4 | 17 GREATER GRAND CROSSING | Verified | 10/23/1979 - |
| 20-32-103-007-0000 | 1405 W 79TH ST | Owned by City - | B1-1 | 17 AUBURN GRESHAM | Verified | 8/16/1999 - |
| 20-19-327-021-0000 | 2009 W 69TH ST | Owned by City - | RS-3 | 17 WEST ENGLEWOOD | Verified | 10/22/2007 - |
| 20-28-321-010-0000 | 7829 S HALSTED ST | Owned by City - | B1-3 | 17 AUBURN GRESHAM | Partially Verified | ,, |
| 20-29-221-019-0000 | 7347 S SANGAMON ST | Owned by City - | RS-3 | 17 ENGLEWOOD | Unverified | _ |
| 20-33-100-031-0000 | 7934 S EMERALD AVE | Owned by City - | B1-2 | 17 AUBURN GRESHAM | Verified | 4/28/1994 - |
| 20-33-100-015-0000 | 7953 S HALSTED ST | Owned by City - | B1-1 | 17 AUBURN GRESHAM | Verified | 4/15/2005 - |
| 20-19-327-017-0000 | 2019 W 69TH ST | Owned by City - | RS-2 | 17 WEST ENGLEWOOD | Verified | 11/15/2010 - |
| 20-29-132-060-0000 | 7420 S RACINE AVE | Owned by City - | B1-1 | 17 WEST ENGLEWOOD | Unverified | |
| 20-28-319-026-0000 | 436 W WINNECONNA PKWY | Owned by City - | RT-4 | 17 GREATER GRAND CROSSING | Unverified - | |
| 20-32-105-003-0000 | 1311 W 79TH ST | Owned by City - | B1-2 | 17 AUBURN GRESHAM | Unverified - | |
| 20-28-321-012-0000 | 7839 S HALSTED ST | Owned by City - | B1-3 | 17 AUBURN GRESHAM | Unverified | |
| 20-33-104-005-0000 | 7910 S PARNELL AVE | Owned by City - | RS-3 | 17 CHATHAM | Unverified - | |
| 20-30-122-032-0000 | 7320 S DAMEN AVE | Owned by City - | RS-2 | 17 WEST ENGLEWOOD | Unverified - | |
| 20-20-307-029-0000 | 6758 S RACINE AVE | Owned by City - | RS-3 | 17 WEST ENGLEWOOD | Unverified | |
| 20-20-310-008-0000 | 6821 S LAFLIN ST | Owned by City - | RS-3 | 17 WEST ENGLEWOOD | Onvermed | |
| 20-19-410-040-0000 20-19-415-032-0000 | 1848 W 69TH ST 6824 S ASHLAND AVE | Owned by City - Owned by City - | RS-3 B3-2 | 17 WEST ENGLEWOOD 17 WEST ENGLEWOOD | Unverified - | - |
| 20-19-417-032-0000 | 6959 S WINCHESTER AVE | Owned by City - | RS-3 | 17 WEST ENGLEWOOD 17 WEST ENGLEWOOD | Unverified - | - |
| 20-19-417-022-0000 | 6921 S PAULINA ST | Owned by City - | RS-3 | 17 WEST ENGLEWOOD 17 WEST ENGLEWOOD | Unverified - | - |
| 20-19-422-031-0000 | 6922 S MARSHFIELD AVE | Owned by City - | RS-3 | 17 WEST ENGLEWOOD | Unverified | |
| 20-20-304-010-0000 | 6715 S LOOMIS BLVD | Owned by City - | RS-3 | 17 WEST ENGLEWOOD | Unverified | _ |
| 20-20-311-034-0000 | 6844 S LOOMIS BLVD | Owned by City - | RS-3 | 17 WEST ENGLEWOOD | Verified | 1/23/2006 - |
| 20-28-319-011-0000 | 7747 S NORMAL AVE | Owned by City - | RT-4 | 17 GREATER GRAND CROSSING | Verified | 7/7/1998 - |
| 20-20-307-006-0000 | 6741 S ELIZABETH ST | Owned by City - | RS-3 | 17 WEST ENGLEWOOD | Partially Verified | 9/9/2008 - |
| 20-20-315-029-0000 | 6822 S RACINE AVE | Owned by City - | B1-1 | 17 WEST ENGLEWOOD | Verified | 1/31/2006 - |
| 20-28-318-032-0000 | 7738 S NORMAL AVE | Owned by City - | RT-4 | 17 GREATER GRAND CROSSING | Unverified | |
| 20-28-319-014-0000 | 7755 S NORMAL AVE | Owned by City - | RT-4 | 17 GREATER GRAND CROSSING | Unverified | |
| 20-32-103-006-0000 | 1407 W 79TH ST | Owned by City - | B1-1 | 17 AUBURN GRESHAM | Verified | 6/18/1999 - |
| 20-28-414-021-0000 | 7734 S VINCENNES AVE | Owned by City - | C1-2 | 17 GREATER GRAND CROSSING | Unverified | |
| 20-32-202-030-0000 | 7956 S CARPENTER ST | Owned by City - | RT-4 | 17 AUBURN GRESHAM | Unverified - | |
| 20-29-124-006-0000 | 1269 W 73RD ST | Owned by City - | RS-2 | 17 WEST ENGLEWOOD | Unverified - | |
| 20-29-124-035-0000 | 1262 W 73RD PL | Owned by City - | RS-2 | 17 WEST ENGLEWOOD | Onvermed | |
| 20-33-112-042-0000 | 512 W 81ST ST | Owned by City - | RS-3 | 17 CHATHAM | Unverified - | |
| 20-30-400-001-0000 | 7503 S DAMEN AVE | Owned by City - | M2-2 | 17 AUBURN GRESHAM | Onvermed | |
| 20-30-423-005-0000 | 7717 S HONORE ST | Owned by City - | RS-2 | 17 AUBURN GRESHAM | Unverified - | |
| 20-19-322-001-0000 | 2323 W 69TH ST | Owned by City - | B3-1 | 17 CHICAGO LAWN | Unverified | |
| 20-19-408-021-0000 | 6806 S WINCHESTER AVE | Owned by City - | RS-3 | 17 WEST ENGLEWOOD | Unverified - | |
| 20-20-318-029-0000 | 6934 S BISHOP ST | Owned by City - | RS-3 | 17 WEST ENGLEWOOD | | - |
| 20-19-413-040-0000 | 1712 W 69TH ST | Owned by City - | RS-3 RS-3 | 17 WEST ENGLEWOOD 17 WEST ENGLEWOOD | Unverified - | - |
| 20-19-413-041-0000 20-20-314-032-0000 | 1710 W 69TH ST 6830 S ELIZABETH ST | Owned by City - Owned by City - | RS-3 | 17 WEST ENGLEWOOD 17 WEST ENGLEWOOD | Unverified - | - |
| 20-19-422-002-0000 | 1655 W 69TH ST | Owned by City - | RS-3 | 17 WEST ENGLEWOOD | Unverified | |
| 20-19-311-036-0000 | 6844 S OAKLEY AVE | Owned by City - | RS-2 | 17 CHICAGO LAWN | Verified | 5/31/2017 - |
| 20-29-430-027-0000 | 858 W 79TH ST | Owned by City - | B1-2 | 17 AUBURN GRESHAM | Unverified | ,, |
| 20-29-430-030-0000 | 842 W 79TH ST | Owned by City - | B1-2 | 17 AUBURN GRESHAM | Unverified | _ |
| 20-29-229-029-0000 | 7428 S GREEN ST | Owned by City - | RS-3 | 17 ENGLEWOOD | Verified | 10/22/1979 - |
| 20-19-327-020-0000 | 2011 W 69TH ST | Owned by City - | RS-3 | 17 WEST ENGLEWOOD | Verified | 10/22/2007 - |
| 20-29-423-030-0000 | 7720 S HALSTED ST | Owned by City - | B3-1 | 17 AUBURN GRESHAM | Verified | 12/31/2003 - |
| 20-33-100-013-0000 | 7937 S HALSTED ST | Owned by City - | B1-1 | 17 AUBURN GRESHAM | Verified | 6/15/1999 - |
| 20 22 100 017 0000 | 7957 S HALSTED ST | Owned by City - | B1-1 | 17 AUBURN GRESHAM | Verified | 12/28/1999 - |
| 20-33-100-017-0000 | 7337 3111123123 31 | | | | Varified | |
| 20-33-100-017-0000 20-19-327-018-0000 | 2015 W 69TH ST | Owned by City - | RS-3 | 17 WEST ENGLEWOOD | Verified | 11/15/2010 - |
| | | | RS-3 RS-3 | 17 WEST ENGLEWOOD 17 WEST ENGLEWOOD | Verified | 11/15/2010 - 10/11/2017 - |
| 20-19-327-018-0000 20-20-306-011-0000 20-28-319-006-0000 | 2015 W 69TH ST 6723 S THROOP ST 7725 S NORMAL AVE | Owned by City - Owned by City - Owned by City - | RS-3 RT-4 | 17 WEST ENGLEWOOD 17 GREATER GRAND CROSSING | Verified Unverified | |
| 20-19-327-018-0000 20-20-306-011-0000 20-28-319-006-0000 20-28-320-013-0000 | 2015 W 69TH ST 6723 S THROOP ST 7725 S NORMAL AVE 412 W WINNECONNA PKWY | Owned by City - Owned by City - Owned by City - Owned by City - | RS-3 RT-4 RT-4 | 17 WEST ENGLEWOOD 17 GREATER GRAND CROSSING 17 GREATER GRAND CROSSING | Verified Unverified Unverified | |
| 20-19-327-018-0000 20-20-306-011-0000 20-28-319-006-0000 20-28-320-013-0000 20-28-321-008-0000 | 2015 W 69TH ST 6723 S THROOP ST 7725 S NORMAL AVE 412 W WINNECONNA PKWY 7821 S HALSTED ST | Owned by City - | RS-3 RT-4 RT-4 B1-3 | 17 WEST ENGLEWOOD 17 GREATER GRAND CROSSING 17 GREATER GRAND CROSSING 17 AUBURN GRESHAM | Verified Unverified Unverified Unverified | |
| 20-19-327-018-0000 20-20-306-011-0000 20-28-319-006-0000 20-28-320-013-0000 20-28-321-008-0000 20-32-105-004-0000 | 2015 W 69TH ST 6723 S THROOP ST 7725 S NORMAL AVE 412 W WINNECONNA PKWY 7821 S HALSTED ST 1319 W 79TH ST | Owned by City - | RS-3 RT-4 RT-4 B1-3 B1-2 | 17 WEST ENGLEWOOD 17 GREATER GRAND CROSSING 17 GREATER GRAND CROSSING 17 AUBURN GRESHAM 17 AUBURN GRESHAM | Verified Unverified Unverified Unverified Unverified | |
| 20-19-327-018-0000 20-20-306-011-0000 20-28-319-006-0000 20-28-320-013-0000 20-28-321-008-0000 20-32-105-004-0000 20-33-101-012-0000 | 2015 W 69TH ST 6723 S THROOP ST 7725 S NORMAL AVE 412 W WINNECONNA PKWY 7821 S HALSTED ST 1319 W 79TH ST 7925 S EMERALD AVE | Owned by City - | RS-3 RT-4 RT-4 B1-3 B1-2 RS-3 | 17 WEST ENGLEWOOD 17 GREATER GRAND CROSSING 17 GREATER GRAND CROSSING 17 AUBURN GRESHAM 17 AUBURN GRESHAM 17 AUBURN GRESHAM | Verified Unverified Unverified Unverified Unverified Unverified Unverified | |
| 20-19-327-018-0000 20-20-306-011-0000 20-28-319-006-0000 20-28-320-013-0000 20-32-105-004-0000 20-33-101-012-0000 20-28-312-009-0000 | 2015 W 69TH ST 6723 S THROOP ST 7725 S NORMAL AVE 412 W WINNECONNA PKWY 7821 S HALSTED ST 1319 W 79TH ST 7925 S EMERALD AVE 7641 S NORMAL AVE | Owned by City - | RS-3 RT-4 RT-4 B1-3 B1-2 RS-3 RT-4 | 17 WEST ENGLEWOOD 17 GREATER GRAND CROSSING 17 GREATER GRAND CROSSING 17 AUBURN GRESHAM 17 AUBURN GRESHAM 17 AUBURN GRESHAM 17 GREATER GRAND CROSSING | Verified Unverified Unverified Unverified Unverified Unverified Unverified Unverified | |
| 20-19-327-018-0000 20-20-306-011-0000 20-28-319-006-0000 20-28-320-013-0000 20-28-321-008-0000 20-32-105-004-0000 20-33-101-012-0000 20-28-312-009-0000 20-29-115-009-0000 | 2015 W 69TH ST 6723 S THROOP ST 7725 S NORMAL AVE 412 W WINNECONNA PKWY 7821 S HALSTED ST 1319 W 79TH ST 7925 S EMERALD AVE 7641 S NORMAL AVE 7257 S ASHLAND AVE | Owned by City | RS-3 RT-4 RT-4 B1-3 B1-2 RS-3 RT-4 B3-1 | 17 WEST ENGLEWOOD 17 GREATER GRAND CROSSING 17 GREATER GRAND CROSSING 17 AUBURN GRESHAM 17 AUBURN GRESHAM 17 AUBURN GRESHAM 17 GUBURN GRESHAM 17 GREATER GRAND CROSSING 17 WEST ENGLEWOOD | Verified Unverified Unverified Unverified Unverified Unverified Unverified Unverified Unverified | |
| 20-19-327-018-0000 20-20-306-011-0000 20-28-319-006-0000 20-28-321-008-0000 20-28-321-008-0000 20-33-101-012-0000 20-33-101-012-0000 20-28-312-009-0000 20-33-112-018-0000 | 2015 W 69TH ST 6723 S THROOP ST 7725 S NORMAL AVE 412 W WINNECONNA PKWY 7821 S HALSTED ST 1319 W 79TH ST 7925 S EMERALD AVE 7641 S NORMAL AVE 7257 S ASHLAND AVE 8039 S PARNELL AVE | Owned by City | RS-3 RT-4 RT-4 B1-3 B1-2 RS-3 RT-4 B3-1 RS-3 | 17 WEST ENGLEWOOD 17 GREATER GRAND CROSSING 17 GREATER GRAND CROSSING 17 AUBURN GRESHAM 17 AUBURN GRESHAM 17 AUBURN GRESHAM 17 GREATER GRAND CROSSING 17 WEST ENGLEWOOD 17 CHATHAM | Verified Unverified | |
| 20-19-327-018-0000 20-20-306-011-0000 20-28-319-006-0000 20-28-320-013-0000 20-28-321-008-0000 20-32-105-004-0000 20-33-101-012-0000 20-28-312-009-0000 20-29-115-009-0000 20-29-115-018-0000 20-29-129-031-0000 | 2015 W 69TH ST 6723 S THROOP ST 7725 S NORMAL AVE 412 W WINNECONNA PKWY 7821 S HALSTED ST 1319 W 79TH ST 7925 S EMERALD AVE 7641 S NORMAL AVE 7257 S ASHLAND AVE 8039 S PARNELL AVE 1272 W 74TH ST | Owned by City - | RS-3 RT-4 RT-4 B1-3 B1-2 RS-3 RT-4 B3-1 RS-3 RS-2 | 17 WEST ENGLEWOOD 17 GREATER GRAND CROSSING 17 GREATER GRAND CROSSING 17 AUBURN GRESHAM 17 AUBURN GRESHAM 17 AUBURN GRESHAM 17 GREATER GRAND CROSSING 17 WEST ENGLEWOOD 17 CHATHAM 17 WEST ENGLEWOOD | Verified Unverified | |
| 20-19-327-018-0000 20-20-306-011-0000 20-28-319-006-0000 20-28-320-013-0000 20-28-321-008-0000 20-32-105-004-0000 20-33-101-012-0000 20-28-312-009-0000 20-28-112-009-0000 20-33-112-018-0000 20-29-115-009-0000 20-29-130-0000 20-29-130-0000 20-29-130-0000 | 2015 W 69TH ST 6723 S THROOP ST 7725 S NORMAL AVE 412 W WINNECONNA PKWY 7821 S HALSTED ST 1319 W 79TH ST 7925 S EMERALD AVE 7641 S NORMAL AVE 7257 S ASHLAND AVE 8039 S PARNELL AVE 1272 W 74TH ST 6814 S ELIZABETH ST | Owned by City | RS-3 RT-4 RT-4 B1-3 B1-2 RS-3 RT-4 B3-1 RS-3 RS-2 RS-3 | 17 WEST ENGLEWOOD 17 GREATER GRAND CROSSING 17 GREATER GRAND CROSSING 17 AUBURN GRESHAM 17 AUBURN GRESHAM 17 AUBURN GRESHAM 17 GREATER GRAND CROSSING 17 WEST ENGLEWOOD 17 WEST ENGLEWOOD 17 WEST ENGLEWOOD | Verified Unverified | |
| 20-19-327-018-0000 20-20-306-011-0000 20-28-319-006-0000 20-28-320-013-0000 20-28-321-008-0000 20-32-105-004-0000 20-33-101-012-0000 20-28-312-009-0000 20-29-115-009-0000 20-29-115-018-0000 20-29-129-031-0000 | 2015 W 69TH ST 6723 S THROOP ST 7725 S NORMAL AVE 412 W WINNECONNA PKWY 7821 S HALSTED ST 1319 W 79TH ST 7925 S EMERALD AVE 7641 S NORMAL AVE 7257 S ASHLAND AVE 8039 S PARNELL AVE 1272 W 74TH ST | Owned by City - | RS-3 RT-4 RT-4 B1-3 B1-2 RS-3 RT-4 B3-1 RS-3 RS-2 | 17 WEST ENGLEWOOD 17 GREATER GRAND CROSSING 17 GREATER GRAND CROSSING 17 AUBURN GRESHAM 17 AUBURN GRESHAM 17 AUBURN GRESHAM 17 GREATER GRAND CROSSING 17 WEST ENGLEWOOD 17 CHATHAM 17 WEST ENGLEWOOD | Verified Unverified | |
| 20-19-327-018-0000 20-20-306-011-0000 20-28-319-006-0000 20-28-321-008-0000 20-32-105-004-0000 20-32-105-004-0000 20-32-115-009-0000 20-29-115-009-0000 20-29-115-010-0000 20-29-129-031-0000 20-29-129-031-0000 20-20-314-026-0000 20-20-315-010-0000 20-20-315-010-0000 | 2015 W 69TH ST 6723 S THROOP ST 7725 S NORMAL AVE 412 W WINNECONNA PKWY 7821 S HALSTED ST 1319 W 79TH ST 7925 S EMERALD AVE 7641 S NORMAL AVE 7257 S ASHLAND AVE 8039 S PARNELL AVE 1272 W 74TH ST 6814 S ELIZABETH ST 6827 S ELIZABETH ST 1214 W 69TH ST | Owned by City | RS-3 RT-4 RT-4 B1-3 B1-2 RS-3 RT-4 B3-1 RS-3 RS-2 RS-3 | 17 WEST ENGLEWOOD 17 GREATER GRAND CROSSING 17 GREATER GRAND CROSSING 17 AUBURN GRESHAM 17 AUBURN GRESHAM 17 AUBURN GRESHAM 17 GREATER GRAND CROSSING 17 WEST ENGLEWOOD 17 CHATHAM 17 WEST ENGLEWOOD | Verified Unverified | |
| 20-19-327-018-0000 20-20-306-011-0000 20-28-319-006-0000 20-28-321-008-0000 20-28-321-008-0000 20-33-101-012-0000 20-33-101-012-0000 20-28-312-009-0000 20-33-112-018-0000 20-39-115-019-0000 20-29-115-019-0000 20-20-315-010-0000 20-20-315-010-0000 | 2015 W 69TH ST 6723 S THROOP ST 7725 S NORMAL AVE 412 W WINNECONNA PKWY 7821 S HALSTED ST 1319 W 79TH ST 7925 S EMERALD AVE 7641 S NORMAL AVE 7257 S ASHLAND AVE 8039 S PARNELL AVE 1272 W 74TH ST 6814 S ELIZABETH ST 6827 S ELIZABETH ST | Owned by City | RS-3 RT-4 RT-4 B1-3 B1-2 RS-3 RT-4 B3-1 RS-3 RS-2 RS-3 RS-3 | 17 WEST ENGLEWOOD 17 GREATER GRAND CROSSING 17 GREATER GRAND CROSSING 17 AUBURN GRESHAM 17 AUBURN GRESHAM 17 AUBURN GRESHAM 17 GREATER GRAND CROSSING 17 WEST ENGLEWOOD 17 CHATHAM 17 WEST ENGLEWOOD 17 WEST ENGLEWOOD 17 WEST ENGLEWOOD | Verified Unverified | |
| 20-19-327-018-0000 20-20-306-011-0000 20-28-319-006-0000 20-28-320-013-0000 20-28-321-008-0000 20-38-310-1012-0000 20-33-101-012-0000 20-28-312-009-0000 20-28-312-009-0000 20-29-115-009-0000 20-29-15-009-0000 20-29-15-010-0000 20-20-315-010-0000 20-20-315-010-0000 20-20-315-010-0000 20-20-315-020-0000 20-19-422-008-0000 | 2015 W 69TH ST 6723 S THROOP ST 7725 S NORMAL AVE 412 W WINNECONNA PKWY 7821 S HALSTED ST 1319 W 79TH ST 7925 S EMERALD AVE 7641 S NORMAL AVE 7257 S ASHLAND AVE 8039 S PARNELL AVE 1272 W 74TH ST 6827 S ELIZABETH ST 1214 W 69TH ST | Owned by City | RS-3 RT-4 RT-4 B1-3 B1-2 RS-3 RT-4 B3-1 RS-3 RS-2 RS-3 RS-3 RS-3 | 17 WEST ENGLEWOOD 17 GREATER GRAND CROSSING 17 GREATER GRAND CROSSING 17 AUBURN GRESHAM 17 AUBURN GRESHAM 17 AUBURN GRESHAM 17 GREATER GRAND CROSSING 17 WEST ENGLEWOOD 17 CHATHAM 17 WEST ENGLEWOOD | Verified Unverified | |
| 20-19-327-018-0000 20-20-306-011-0000 20-28-319-006-0000 20-28-321-008-0000 20-28-321-008-0000 20-33-101-012-0000 20-33-101-012-0000 20-33-112-018-0000 20-33-112-018-0000 20-29-115-009-0000 20-20-315-010-0000 20-20-315-010-0000 20-20-315-010-0000 20-20-315-010-0000 20-20-315-010-0000 20-20-315-010-0000 20-20-315-010-0000 20-20-315-010-0000 20-20-315-010-0000 20-20-305-020-00000 20-20-305-020-00000 | 2015 W 69TH ST 6723 S THROOP ST 7725 S NORMAL AVE 412 W WINNECONNA PKWY 7821 S HALSTED ST 1319 W 79TH ST 7925 S EMERALD AVE 7641 S NORMAL AVE 2725 Y ASHLAND AVE 8039 S PARNELL AVE 1272 W 74TH ST 6821 S ELIZABETH ST 1214 W 69TH ST 1641 W 69TH ST 6741 S ADA ST | Owned by City | RS-3 RT-4 RT-4 B1-3 B1-2 RS-3 RT-4 B3-1 RS-3 RS-2 RS-3 RS-3 RS-3 RS-3 | 17 WEST ENGLEWOOD 17 GREATER GRAND CROSSING 17 GREATER GRAND CROSSING 17 AUBURN GRESHAM 17 AUBURN GRESHAM 17 AUBURN GRESHAM 17 GREATER GRAND CROSSING 17 WEST ENGLEWOOD 17 CHATHAM 17 WEST ENGLEWOOD | Verified Unverified | 10/11/2017 |
| 20-19-327-018-0000 20-20-306-011-0000 20-28-319-006-0000 20-28-321-008-0000 20-32-105-004-0000 20-32-105-004-0000 20-32-115-009-0000 20-29-115-009-0000 20-29-112-018-0000 20-29-129-031-0000 20-20-314-026-0000 20-20-315-010-0000 20-20-315-010-0000 20-20-315-010-0000 20-20-315-010-0000 20-20-315-010-0000 20-20-315-010-0000 20-20-315-010-0000 20-20-315-010-0000 20-20-315-010-0000 | 2015 W 69TH ST 6723 S THROOP ST 7725 S NORMAL AVE 412 W WINNECONNA PKWY 7821 S HALSTED ST 1319 W 79TH ST 7925 S EMERALD AVE 7641 S NORMAL AVE 7257 S ASHLAND AVE 8039 S PARNELL AVE 1272 W 74TH ST 6814 S ELIZABETH ST 1214 W 69TH ST 1641 W 69TH ST 16741 S ADA ST 852 W 79TH ST | Owned by City | RS-3 RT-4 B1-3 B1-2 RS-3 RT-4 B3-1 RS-3 RS-2 RS-3 RS-3 RS-3 RS-3 RS-3 RS-3 RS-3 RS-3 | 17 WEST ENGLEWOOD 17 GREATER GRAND CROSSING 17 GREATER GRAND CROSSING 17 AUBURN GRESHAM 17 AUBURN GRESHAM 17 AUBURN GRESHAM 17 GREATER GRAND CROSSING 17 WEST ENGLEWOOD 17 CHATHAM 17 WEST ENGLEWOOD 17 AUBURN GRESHAM | Verified Unverified | 10/11/2017 |
| 20-19-327-018-0000 20-20-306-011-0000 20-28-319-006-0000 20-28-320-013-0000 20-28-321-008-0000 20-32-310-0000 20-33-101-012-0000 20-33-101-012-0000 20-29-115-009-0000 20-33-112-018-0000 20-20-315-010-0000 20-20-315-010-0000 20-20-315-00000 20-20-315-000000 20-20-315-00000 20-20-315-00000 20-20-315-00000 20-20-315-00000 20-20-315-00000 20-20-315-00000 20-20-315-00000 20-20-315-00000 20-20-315-00000 20-20-315-00000 20-20-315-00000 20-20-315-00000 20-20-315-00000 20-20-315-00000 20-20-315-00000 20-20-315-00000 20-20-315-00000 20-20-315-00000 20-20-315-00000 20-20-315-00000 20-20-315-00000 20-20-315-00000 20-20-315-00000 20-20-315-00000 | 2015 W 69TH ST 6723 S THROOP ST 7725 S NORMAL AVE 412 W WINNECONNA PKWY 7821 S HALSTED ST 1319 W 79TH ST 7925 S EMERALD AVE 7641 S NORMAL AVE 8039 S PARNELL AVE 1272 W 74TH ST 6814 S ELIZABETH ST 6827 S ELIZABETH ST 1641 W 69TH ST 1641 W 69TH ST 1641 W 69TH ST 838 W 79TH ST 838 W 79TH ST 934 W 79TH ST 7719 S FIELDING AVE | Owned by City | RS-3 RT-4 B1-3 B1-2 RS-3 RT-4 B3-1 RS-3 RS-2 RS-3 RS-3 RS-3 RS-3 RS-3 RS-3 RS-3 RS-3 | 17 WEST ENGLEWOOD 17 GREATER GRAND CROSSING 17 GREATER GRAND CROSSING 17 GREATER GRAND CROSSING 17 AUBURN GRESHAM 17 AUBURN GRESHAM 17 GREATER GRAND CROSSING 17 WEST ENGLEWOOD 17 CHATHAM 17 WEST ENGLEWOOD 17 AUBURN GRESHAM 17 AUBURN GRESHAM 17 AUBURN GRESHAM 17 GREATER GRAND CROSSING | Verified Unverified | 10/11/2017 |
| 20-19-327-018-0000 20-20-306-011-0000 20-28-319-006-0000 20-28-320-013-0000 20-28-321-008-0000 20-33-101-012-0000 20-33-101-012-0000 20-33-112-018-0000 20-33-112-018-0000 20-29-115-009-0000 20-20-315-010-0000 20-20-315-010-0000 20-20-315-010-0000 20-20-315-010-0000 20-20-315-010-0000 20-20-315-010-0000 20-20-315-010-0000 20-20-315-010-0000 20-20-315-010-0000 20-20-315-010-0000 20-20-315-010-0000 20-20-315-010-0000 20-20-315-010-0000 20-20-315-010-0000 20-20-315-010-0000 20-20-315-010-0000 20-20-315-010-0000 20-20-315-010-0000 20-20-315-010-0000 20-20-315-010-0000 20-20-315-010-0000 20-20-315-010-0000 | 2015 W 69TH ST 6723 S THROOP ST 7725 S NORMAL AVE 412 W WINNECONNA PKWY 7821 S HALSTED ST 1319 W 79TH ST 7925 S EMERALD AVE 7641 S NORMAL AVE 8039 S PARNELL AVE 8039 S PARNELL AVE 1272 W 74TH ST 6814 S ELIZABETH ST 6814 S ELIZABETH ST 1214 W 69TH ST 1641 W 69TH ST 6741 S ADA ST 852 W 79TH ST 838 W 79TH ST 938 W 79TH ST | Owned by City | RS-3 RT-4 B1-3 B1-2 RS-3 RT-4 B3-1 RS-3 RS-3 RS-3 RS-3 RS-3 RS-3 B1-2 B1-2 | 17 WEST ENGLEWOOD 17 GREATER GRAND CROSSING 17 GREATER GRAND CROSSING 17 AUBURN GRESHAM 17 AUBURN GRESHAM 17 AUBURN GRESHAM 17 GREATER GRAND CROSSING 17 WEST ENGLEWOOD 17 CHATHAM 17 WEST ENGLEWOOD 17 AUBURN GRESHAM 17 AUBURN GRESHAM 17 AUBURN GRESHAM 17 GREATER GRAND CROSSING 17 WEST ENGLEWOOD | Verified Unverified | 10/11/2017 |
| 20-19-327-018-0000 20-20-306-011-0000 20-28-319-006-0000 20-28-320-013-0000 20-28-321-008-0000 20-33-101-012-0000 20-33-101-012-0000 20-33-112-018-0000 20-33-112-018-0000 20-29-115-009-0000 20-29-115-010-0000 20-20-315-010-0000 20-20-315-010-0000 20-20-315-010-0000 20-20-315-010-0000 20-20-315-010-0000 20-20-315-010-0000 20-29-430-028-0000 20-29-430-028-0000 20-29-438-010-0000 20-29-438-010-0000 20-29-438-010-0000 20-29-438-010-0000 20-29-438-010-0000 20-29-438-010-0000 20-29-438-010-0000 20-29-438-010-0000 20-29-438-010-0000 20-29-438-010-0000 20-29-438-010-0000 20-29-438-010-0000 20-29-438-010-0000 | 2015 W 69TH ST 6723 S THROOP ST 7725 S NORMAL AVE 412 W WINNECONNA PKWY 7821 S HALSTED ST 1319 W 79TH ST 7925 S EMERALD AVE 7641 S NORMAL AVE 8039 S PARNELL AVE 1272 W 74TH ST 6814 S ELIZABETH ST 6814 S ELIZABETH ST 1214 W 69TH ST 1641 W 69TH ST 16741 S ADA ST 852 W 79TH ST 838 W 79TH ST 934 W 79TH ST | Owned by City | RS-3 RT-4 B1-3 B1-2 RS-3 RT-4 B3-1 RS-3 RS-3 RS-3 RS-3 RS-3 B1-2 B1-2 RT-4 M2-2 RT-4 | 17 WEST ENGLEWOOD 17 GREATER GRAND CROSSING 17 GREATER GRAND CROSSING 17 AUBURN GRESHAM 17 AUBURN GRESHAM 17 AUBURN GRESHAM 17 GREATER GRAND CROSSING 17 WEST ENGLEWOOD 17 CHATHAM 17 WEST ENGLEWOOD 17 AUBURN GRESHAM 17 AUBURN GRESHAM 17 AUBURN GRESHAM 17 GREATER GRAND CROSSING 17 WEST ENGLEWOOD 17 WEST ENGLEWOOD 17 AUBURN GRESHAM 17 GREATER GRAND CROSSING 17 WEST ENGLEWOOD | Verified Unverified | 10/11/2017 |
| 20-19-327-018-0000 20-20-306-011-0000 20-28-319-006-0000 20-28-320-013-0000 20-28-321-008-0000 20-28-321-008-0000 20-32-105-004-0000 20-33-101-012-0000 20-28-312-009-0000 20-33-112-018-0000 20-29-139-0000 20-29-139-0000 20-20-315-000000 20-20-315-0000000 20-20-315-000000 20-29-310-0000 20-29-310-0000 20-29-310-0000 20-29-310-0000 20-29-318-010-0000 20-29-318-010-0000 20-29-318-010-0000 20-29-318-010-0000 20-29-416-0006-0000 20-29-416-006-00000 20-29-416-006-00000 20-29-416-006-00000 | 2015 W 69TH ST 6723 S THROOP ST 7725 S NORMAL AVE 412 W WINNECONNA PKWY 7821 S HALSTED ST 1319 W 79TH ST 7925 S EMERALD AVE 7641 S NORMAL AVE 8039 S PARNELL AVE 1272 W 74TH ST 6814 S ELIZABETH ST 6821 S ELIZABETH ST 1641 W 69TH ST 1641 W 69TH ST 1641 W 69TH ST 1641 W 79TH ST 1838 W 79TH ST 1838 W 79TH ST 7719 S HELDING AVE 7449 S ASHLAND AVE 7713 S RACINE AVE 7711 S PEORIA ST | Owned by City | RS-3 RT-4 B1-3 B1-2 RS-3 RT-4 B3-1 RS-3 RS-2 RS-3 RS-3 RS-3 RS-3 RS-3 RS-3 RS-3 RS-3 | 17 WEST ENGLEWOOD 17 GREATER GRAND CROSSING 17 GREATER GRAND CROSSING 17 GREATER GRAND CROSSING 17 AUBURN GRESHAM 17 AUBURN GRESHAM 17 GREATER GRAND CROSSING 17 WEST ENGLEWOOD 17 CHATHAM 17 WEST ENGLEWOOD 17 GRESHAM 17 AUBURN GRESHAM 17 AUBURN GRESHAM 17 GREATER GRAND CROSSING 17 WEST ENGLEWOOD 17 AUBURN GRESHAM 17 GREATER GRAND CROSSING 17 WEST ENGLEWOOD 17 AUBURN GRESHAM 17 AUBURN GRESHAM | Verified Unverified | 10/11/2017 |
| 20-19-327-018-0000 20-20-306-011-0000 20-28-319-006-0000 20-28-320-013-0000 20-28-321-008-0000 20-32-105-004-0000 20-33-101-012-0000 20-33-101-012-0000 20-33-112-018-0000 20-29-115-009-0000 20-29-129-031-0000 20-20-315-010-0000 20-20-315-010-0000 20-20-315-020-0000 20-20-305-020-0000 20-29-430-028-0000 20-29-430-028-0000 20-29-430-0328-0000 20-29-418-010-0000 20-29-418-010-0000 20-29-418-010-0000 20-29-418-010-0000 20-29-418-010-0000 20-29-418-010-0000 20-29-418-010-0000 20-29-418-010-0000 20-29-418-010-0000 20-29-418-010-0000 20-29-418-010-0000 20-29-418-010-0000 20-29-418-010-0000 20-29-418-010-0000 20-29-418-010-0000 20-29-418-010-0000 20-29-418-010-0000 | 2015 W 69TH ST 6723 S THROOP ST 7725 S NORMAL AVE 412 W WINNECONNA PKWY 7821 S HALSTED ST 1319 W 79TH ST 7925 S EMERALD AVE 7641 S NORMAL AVE 2757 S ASHLAND AVE 8039 S PARNELL AVE 1272 W 74TH ST 6827 S ELIZABETH ST 6827 S ELIZABETH ST 1244 W 69TH ST 1641 W 69TH ST 1641 W 69TH ST 6741 S ADA ST 852 W 79TH ST 934 W 79TH ST 934 W 79TH ST 934 W 79TH ST 7719 S FIELDING AVE 7713 S RACINE AVE 7713 S RACINE AVE 7713 S RACINE AVE 7713 S PACINE AST 7809 S HALSTED ST | Owned by City | RS-3 RT-4 B1-3 B1-2 RS-3 RT-4 B3-1 RS-3 RS-3 RS-3 RS-3 RS-3 RS-3 B1-2 B1-2 B1-2 RT-4 RS-3 RS-3 RS-3 RS-3 RS-3 RS-3 RS-3 RS-3 | 17 WEST ENGLEWOOD 17 GREATER GRAND CROSSING 17 GREATER GRAND CROSSING 17 AUBURN GRESHAM 17 AUBURN GRESHAM 17 AUBURN GRESHAM 17 GREATER GRAND CROSSING 17 WEST ENGLEWOOD 17 CHATHAM 17 WEST ENGLEWOOD 17 AUBURN GRESHAM 17 AUBURN GRESHAM 17 GREATER GRAND CROSSING 17 WEST ENGLEWOOD 17 WEST ENGLEWOOD 17 AUBURN GRESHAM | Verified Unverified | 10/11/2017 |
| 20-19-327-018-0000 20-20-306-011-0000 20-28-319-006-0000 20-28-321-008-0000 20-28-321-008-0000 20-33-101-012-0000 20-33-101-012-0000 20-33-112-018-0000 20-33-112-018-0000 20-29-115-009-0000 20-29-115-00000 20-20-315-010-0000 20-20-315-010-0000 20-20-315-010-0000 20-20-315-010-0000 20-20-315-010-0000 20-29-430-0000 20-29-430-0000 20-29-430-0000 20-29-430-0000 20-29-410-00000 20-29-410-00000 20-29-410-000000 20-29-410-000000 20-29-410-0000000000000000000000000000000000 | 2015 W 69TH ST 6723 S THROOP ST 7725 S NORMAL AVE 412 W WINNECONNA PKWY 7821 S HALSTED ST 1319 W 79TH ST 7925 S EMERALD AVE 7641 S NORMAL AVE 8039 S PARNELL AVE 8039 S PARNELL AVE 1272 W 74TH ST 6814 S EUIZABETH ST 1214 W 69TH ST 1641 W 69TH ST 1641 W 69TH ST 6741 S ADA ST 852 W 79TH ST 838 W 79TH ST 934 S FIELDING AVE 7710 S PEORIA ST 7719 S FACINE AVE 7710 S PEORIA ST 7805 S HALSTED ST 7805 S HALSTED ST | Owned by City | RS-3 RT-4 B1-3 B1-2 RS-3 RT-4 B3-1 RS-3 RS-3 RS-3 RS-3 RS-3 B1-2 B1-2 RT-4 RS-3 B1-2 RT-4 B1-1 RS-3 B1-3 | 17 WEST ENGLEWOOD 17 GREATER GRAND CROSSING 17 GREATER GRAND CROSSING 17 GREATER GRAND CROSSING 17 AUBURN GRESHAM 17 AUBURN GRESHAM 17 AUBURN GRESHAM 18 GREATER GRAND CROSSING 17 WEST ENGLEWOOD 17 CHATHAM 17 WEST ENGLEWOOD 17 AUBURN GRESHAM 17 AUBURN GRESHAM 17 GREATER GRAND CROSSING 17 WEST ENGLEWOOD 17 WEST ENGLEWOOD 17 AUBURN GRESHAM | Verified Unverified | 10/11/2017 |
| 20-19-327-018-0000 20-20-306-011-0000 20-28-319-006-0000 20-28-321-008-0000 20-28-321-008-0000 20-28-321-009-0000 20-32-105-004-0000 20-33-101-012-0000 20-28-312-009-0000 20-33-112-018-0000 20-29-131-010-0000 20-29-131-010-0000 20-20-315-010-0000 20-20-315-00000 20-20-315-00000 20-29-340-0000 20-29-340-0000 20-29-340-0000 20-29-340-0000 20-29-318-010-0000 20-29-416-0000 20-29-416-0000 20-29-416-0000 20-29-416-0000 20-29-416-0000 20-29-416-0000 20-29-410-0000 20-29-431-0000 20-28-321-004-0000 20-28-321-004-0000 20-28-321-004-0000 20-28-321-004-0000 20-28-321-004-0000 20-28-321-004-0000 20-28-321-004-0000 20-28-321-004-0000 | 2015 W 69TH ST 6723 S THROOP ST 7725 S NORMAL AVE 412 W WINNECONNA PKWY 7821 S HALSTED ST 1319 W 79TH ST 7925 S EMERALD AVE 7641 S NORMAL AVE 7257 S ASHLAND AVE 8039 S PARNELL AVE 1272 W 74TH ST 6814 S ELIZABETH ST 16214 W 69TH ST 1641 W 69TH ST 1641 W 69TH ST 1641 W 69TH ST 1741 S ADA ST 1838 W 79TH ST 1838 W 79TH ST 1838 W 79TH ST 1841 W 79TH ST 1842 W 79TH ST 1852 W 79TH ST 1854 W 79TH ST 1854 W 79TH ST 1854 W 79TH ST 1855 S HALSTED ST 1809 S HALSTED ST 1809 S HALSTED ST 1809 S HALSTED ST 1825 S HALSTED ST 1825 S S HALSTED ST 1821 S HALSTED ST | Owned by City | RS-3 RT-4 B1-3 B1-2 RS-3 RT-4 B3-1 RS-3 RS-2 RS-3 RS-3 RS-3 RS-3 RS-3 RS-3 RS-3 RS-3 | 17 WEST ENGLEWOOD 17 GREATER GRAND CROSSING 17 GREATER GRAND CROSSING 17 GREATER GRAND CROSSING 17 AUBURN GRESHAM 17 AUBURN GRESHAM 17 GREATER GRAND CROSSING 17 WEST ENGLEWOOD 17 CHATHAM 17 WEST ENGLEWOOD 17 GRESTENGLEWOOD 17 WEST ENGLEWOOD 17 AUBURN GRESHAM 17 AUBURN GRESHAM 17 GREATER GRAND CROSSING 17 WEST ENGLEWOOD 17 AUBURN GRESHAM | Verified Unverified | 10/11/2017 |
| 20-19-327-018-0000 20-20-306-011-0000 20-28-319-006-0000 20-28-321-008-0000 20-28-321-008-0000 20-32-105-004-0000 20-33-101-012-0000 20-33-101-012-0000 20-33-112-018-0000 20-29-115-009-0000 20-29-129-031-0000 20-20-315-010-0000 20-20-315-010-0000 20-20-315-020-0000 20-20-305-020-0000 20-29-430-028-0000 20-29-430-028-0000 20-29-430-028-0000 20-29-416-006-0000 20-29-416-006-0000 20-29-416-006-0000 20-29-416-006-0000 20-29-311-0000 20-28-321-004-0000 20-28-321-004-0000 20-28-321-004-0000 20-28-321-004-0000 20-28-321-101-00000 20-28-321-101-00000 20-28-321-101-00000 20-28-321-101-00000 20-28-321-101-00000 20-28-321-101-00000 20-28-321-101-00000 | 2015 W 69TH ST 6723 S THROOP ST 7725 S NORMAL AVE 412 W WINNECONNA PKWY 7821 S HALSTED ST 1319 W 79TH ST 7925 S EMERALD AVE 7641 S NORMAL AVE 2757 S ASHLAND AVE 8039 S PARNELL AVE 1272 W 74TH ST 6827 S ELIZABETH ST 6827 S ELIZABETH ST 1241 W 69TH ST 12641 W 69TH ST 1641 W 69TH ST 1641 W 69TH ST 1719 S PIELDING AVE 7713 S ASHLAND AVE 7713 S ASHLAND AVE 7713 S FIELDING AVE 7713 S RACINE AVE 7713 S RACINE AVE 7713 S PAGINE AVE 7713 S PAGINE ST 7809 S HALSTED ST 7825 S HALSTED ST 7825 S HALSTED ST 7835 S HALSTED ST | Owned by City | RS-3 RT-4 B1-3 B1-2 RS-3 RT-4 B3-1 RS-3 RS-3 RS-3 RS-3 RS-3 B1-2 B1-2 B1-2 B1-1 RS-3 B1-3 B1-3 | 17 WEST ENGLEWOOD 17 GREATER GRAND CROSSING 17 GREATER GRAND CROSSING 17 AUBURN GRESHAM 17 AUBURN GRESHAM 17 AUBURN GRESHAM 17 GREATER GRAND CROSSING 17 WEST ENGLEWOOD 17 CHATHAM 17 WEST ENGLEWOOD 17 AUBURN GRESHAM | Verified Unverified | 10/11/2017 |
| 20-19-327-018-0000 20-20-306-011-0000 20-28-319-006-0000 20-28-321-008-0000 20-28-321-008-0000 20-33-101-012-0000 20-33-101-012-0000 20-33-112-018-0000 20-33-112-018-0000 20-33-112-018-0000 20-29-115-009-0000 20-20-315-010-0000 20-20-315-010-0000 20-20-315-010-0000 20-20-315-010-0000 20-20-315-010-0000 20-29-430-028-0000 20-29-430-0000 20-29-430-0000 20-29-431-00000 20-29-431-00000 20-29-431-00000 20-29-431-00000 20-29-431-00000 20-29-431-00000 20-29-431-00000 20-28-331-000000 20-28-331-0000000 20-28-331-0000000000000000000000000000000000 | 2015 W 69TH ST 6723 S THROOP ST 7725 S NORMAL AVE 412 W WINNECONNA PKWY 7821 S HALSTED ST 1319 W 79TH ST 7925 S EMERALD AVE 7641 S NORMAL AVE 8039 S PARNELL AVE 1272 W 74TH ST 6814 S ELIZABETH ST 6814 S ELIZABETH ST 1214 W 69TH ST 6741 S ADA ST 852 W 79TH ST 838 W 79TH ST 934 W 79TH ST 934 W 79TH ST 934 W 79TH ST 7719 S FIELDING AVE 7710 S PEORIA ST 7809 S HALSTED ST 7825 S HALSTED ST 7835 S HALSTED ST 7835 S HALSTED ST 7845 S HALSTED ST | Owned by City | RS-3 RT-4 B1-3 B1-2 RS-3 RT-4 B3-1 RS-3 RS-3 RS-3 RS-3 RS-3 RS-3 B1-2 B1-2 RT-4 M2-2 B1-1 RS-3 B1-3 B1-3 B1-3 B1-3 B1-3 B1-3 | 17 WEST ENGLEWOOD 17 GREATER GRAND CROSSING 17 GREATER GRAND CROSSING 17 GREATER GRAND CROSSING 17 AUBURN GRESHAM 17 AUBURN GRESHAM 17 AUBURN GRESHAM 18 GREATER GRAND CROSSING 17 WEST ENGLEWOOD 17 CHATHAM 19 WEST ENGLEWOOD 17 AUBURN GRESHAM | Verified Unverified | 10/11/2017 |
| 20-19-327-018-0000 20-20-306-011-0000 20-28-319-006-0000 20-28-321-008-0000 20-28-321-008-0000 20-28-321-008-0000 20-32-105-004-0000 20-33-101-012-0000 20-28-312-009-0000 20-33-112-018-0000 20-29-131-0010 20-20-315-010-0000 20-20-315-0000 20-20-315-000000 20-20-315-00000 20-29-430-0000 20-29-430-0000 20-29-430-0000 20-29-430-0000 20-29-430-0000 20-29-430-0000 20-28-312-0000 20-28-312-00000 20-28-312-010-0000 20-28-311-00000 20-28-311-00000 20-28-311-010-0000 20-28-311-010-0000 20-28-311-010-0000 20-28-311-010-0000 20-28-311-010-0000 20-28-311-010-0000 20-28-311-010-0000 20-28-311-010-0000 20-28-311-010-0000 20-28-311-010-0000 20-28-311-010-0000 20-28-311-010-0000 20-28-311-010-0000 20-28-311-010-0000 20-28-311-010-0000 20-28-311-010-0000 20-28-311-010-0000 | 2015 W 69TH ST 6723 S THROOP ST 7725 S NORMAL AVE 412 W WINNECONNA PKWY 7821 S HALSTED ST 1319 W 79TH ST 7925 S EMERALD AVE 7641 S NORMAL AVE 2757 S ASHLAND AVE 8039 S PARNELL AVE 1272 W 74TH ST 6824 S ELIZABETH ST 6824 S ELIZABETH ST 16214 W 69TH ST 1641 W 69TH ST 1641 W 69TH ST 1641 W 79TH ST 1838 W 79TH ST 1934 W 79TH ST 1719 S PIELDING AVE 7713 S RACINE AVE 7713 S RACINE AVE 7713 S PACINE AVE 7713 S PACINE AVE 7713 S PALSTED ST 7805 S HALSTED ST 7825 S HALSTED ST 7845 S HALSTED ST 7875 W 79TH ST 7757 W 79TH ST | Owned by City | RS-3 RT-4 B1-3 B1-2 RS-3 RT-4 B3-1 RS-3 RS-2 RS-3 RS-3 RS-3 RS-3 RS-3 RS-3 B1-2 B1-2 B1-2 B1-1 RS-3 B1-3 B1-3 B1-3 B1-3 B1-3 B1-3 B1-3 B1 | 17 WEST ENGLEWOOD 17 GREATER GRAND CROSSING 17 GREATER GRAND CROSSING 17 GREATER GRAND CROSSING 17 AUBURN GRESHAM 17 AUBURN GRESHAM 17 GREATER GRAND CROSSING 17 WEST ENGLEWOOD 17 AUBURN GRESHAM | Verified Unverified | 10/11/2017 |
| 20-19-327-018-0000 20-20-306-011-0000 20-28-319-006-0000 20-28-320-013-0000 20-28-321-008-0000 20-32-105-004-0000 20-33-101-012-0000 20-33-101-012-0000 20-33-112-018-0000 20-29-115-009-0000 20-29-129-031-0000 20-20-315-010-0000 20-20-315-010-0000 20-20-315-020-0000 20-29-340-028-0000 20-29-430-032-0000 20-29-430-032-0000 20-29-430-032-0000 20-29-4318-010-0000 20-28-318-010-0000 20-28-318-010-0000 20-28-311-009-0000 20-28-311-009-0000 20-28-311-009-0000 20-28-311-009-0000 20-28-311-009-0000 20-28-311-009-0000 20-28-311-009-0000 20-28-311-009-0000 20-28-311-009-0000 20-28-311-009-0000 20-28-311-009-0000 20-28-311-009-0000 20-28-311-009-0000 20-29-318-010-0000 20-28-311-009-0000 20-28-311-009-0000 20-29-318-010-0000 20-29-313-007-0000 | 2015 W 69TH ST 6723 S THROOP ST 7725 S NORMAL AVE 412 W WINNECONNA PKWY 7821 S HALSTED ST 1319 W 79TH ST 7925 S EMERALD AVE 7641 S NORMAL AVE 2725 Y ASHLAND AVE 8039 S PARNELL AVE 1272 W 74TH ST 6827 S EULZABETH ST 6827 S EULZABETH ST 1641 W 69TH ST 1641 W 69TH ST 1641 W 69TH ST 1641 W 69TH ST 1719 S FIELDING AVE 7719 S FIELDING ST 7710 S PEORIA ST 7809 S HALSTED ST 7825 S HALSTED ST 7825 S HALSTED ST 7835 S HALSTED ST 7836 S S HALSTED ST 7837 S ABERDEEN ST 7619 S EGGLESTON AVE | Owned by City | RS-3 RT-4 B1-3 B1-2 RS-3 RT-4 B3-3 RS-2 RS-3 RS-3 RS-3 RS-3 B1-2 B1-2 RS-3 RS-3 B1-2 B1-2 RT-4 RS-3 B1-3 B1-3 B1-3 B1-3 B1-3 B1-3 B1-3 B1 | 17 WEST ENGLEWOOD 17 GREATER GRAND CROSSING 17 GREATER GRAND CROSSING 17 AUBURN GRESHAM 17 AUBURN GRESHAM 17 AUBURN GRESHAM 17 GREATER GRAND CROSSING 17 WEST ENGLEWOOD 17 CHATHAM 17 WEST ENGLEWOOD 17 AUBURN GRESHAM 17 ENGLEWOOD 17 GREATER GRAND CROSSING | Verified Unverified | 10/11/2017 |
| 20-19-327-018-0000 20-20-306-011-0000 20-28-319-006-0000 20-28-321-008-0000 20-28-321-008-0000 20-33-101-012-0000 20-33-101-012-0000 20-33-112-018-0000 20-33-112-018-0000 20-33-112-018-0000 20-29-115-009-0000 20-20-315-010-0000 20-20-315-010-0000 20-20-315-010-0000 20-20-315-010-0000 20-20-315-010-0000 20-29-430-0000 20-29-430-0000 20-29-430-0000 20-29-430-0000 20-29-431-00000 20-29-431-00000 20-29-431-00000 20-29-431-00000 20-29-431-00000 20-29-431-00000 20-29-431-00000 20-29-431-00000 20-28-321-011-00000 20-28-321-011-00000 20-28-321-011-00000 20-28-331-0000000 20-28-331-0000000000000000000000000000000000 | 2015 W 69TH ST 6723 S THROOP ST 7725 S NORMAL AVE 412 W WINNECONNA PKWY 7821 S HALSTED ST 1319 W 79TH ST 7925 S EMERALD AVE 7641 S NORMAL AVE 8039 S PARNELL AVE 1272 W 74TH ST 6814 S ELIZABETH ST 6814 S ELIZABETH ST 1214 W 69TH ST 1641 W 69TH ST 16741 S ADA ST 852 W 79TH ST 838 W 79TH ST 934 W 79TH ST 934 W 79TH ST 7719 S FIELDING AVE 7710 S PEORIA ST 7809 S HALSTED ST 7805 S HALSTED ST 7835 S HALSTED ST 7845 S HALSTED ST 7845 S ABENDEEN ST 7619 S EGGLESTON AVE 7710 S FIELDING AVE | Owned by City | RS-3 RT-4 B1-3 B1-2 RS-3 RT-4 B3-1 RS-3 RS-3 RS-3 RS-3 RS-3 B1-2 B1-2 RT-4 M2-2 B1-1 RS-3 B1-3 B1-3 B1-3 B1-3 B1-3 B1-3 RS-3 RS-3 RS-3 RT-4 RS-3 RS-3 RS-3 RS-3 RS-3 RS-3 RS-3 RS-3 | 17 WEST ENGLEWOOD 17 GREATER GRAND CROSSING 17 GREATER GRAND CROSSING 17 GREATER GRAND CROSSING 17 AUBURN GRESHAM 17 AUBURN GRESHAM 17 GREATER GRAND CROSSING 17 WEST ENGLEWOOD 17 AUBURN GRESHAM | Verified Unverified | 10/11/2017 |
| 20-19-327-018-0000 20-20-306-011-0000 20-28-319-006-0000 20-28-320-013-0000 20-28-321-008-0000 20-28-321-008-0000 20-38-105-004-0000 20-38-101-012-0000 20-28-312-009-0000 20-29-115-009-0000 20-29-115-009-0000 20-29-130-0000 20-20-315-010-0000 20-20-315-010-0000 20-20-315-010-0000 20-29-430-020-0000 20-29-430-020-0000 20-29-430-020-0000 20-29-430-0000 20-29-430-0000 20-29-431-00000 20-28-318-010-0000 20-28-318-010-0000 20-28-311-010-0000 20-28-311-010-0000 20-28-311-010-0000 20-28-311-010-0000 20-28-311-010-0000 20-28-311-010-0000 20-28-311-010-0000 20-28-311-010-0000 20-28-311-010-0000 20-28-311-010-0000 20-28-311-010-0000 20-28-318-010-0000 20-28-318-010-0000 20-28-318-010-0000 20-28-318-010-0000 20-28-318-010-0000 20-28-318-010-0000 20-28-318-010-0000 20-28-318-010-0000 20-28-318-010-0000 20-28-318-010-0000 | 2015 W 69TH ST 6723 S THROOP ST 7725 S NORMAL AVE 412 W WINNECONNA PKWY 7821 S HALSTED ST 1319 W 79TH ST 7925 S EMERALD AVE 7641 S NORMAL AVE 2757 S ASHLAND AVE 8039 S PARNELL AVE 1272 W 74TH ST 6827 S ELIZABETH ST 6827 S ELIZABETH ST 1641 W 69TH ST 1641 W 69TH ST 1641 W 69TH ST 16741 S ADA ST 852 W 79TH ST 934 W 79TH ST 934 W 79TH ST 7719 S PIELDING AVE 7449 S ASHLAND AVE 7713 S RACINE AVE 7713 S RACINE AVE 7713 S PASTED ST 7805 S HALSTED ST 7825 S HALSTED ST 7845 S HALSTED ST 7845 S HALSTED ST 787 W 79TH ST 7737 S ABERDEEN ST 7619 S EGGLESTON AVE 7731 S FEGLING OVE | Owned by City | RS-3 RT-4 B1-3 B1-2 RS-3 RT-4 B3-3 RS-2 RS-3 RS-3 RS-3 RS-3 B1-2 B1-2 RS-3 RS-3 B1-2 B1-2 RT-4 RS-3 B1-3 B1-3 B1-3 B1-3 B1-3 B1-3 B1-3 B1 | 17 WEST ENGLEWOOD 17 GREATER GRAND CROSSING 17 GREATER GRAND CROSSING 17 AUBURN GRESHAM 17 AUBURN GRESHAM 17 AUBURN GRESHAM 17 GREATER GRAND CROSSING 17 WEST ENGLEWOOD 17 CHATHAM 17 WEST ENGLEWOOD 17 AUBURN GRESHAM 17 AUBURN GRESHAM 17 AUBURN GRESHAM 17 GREATER GRAND CROSSING 17 WEST ENGLEWOOD 18 GRESHAM 17 AUBURN GRESHAM 17 GREATER GRAND CROSSING 17 GREATER GRAND CROSSING 17 CHATHAM | Verified Unverified | 10/11/2017 |
| 20-19-327-018-0000 20-20-306-011-0000 20-28-319-006-0000 20-28-321-008-0000 20-28-321-008-0000 20-33-101-012-0000 20-33-101-012-0000 20-33-112-018-0000 20-33-112-018-0000 20-33-112-018-0000 20-29-115-009-0000 20-20-315-010-0000 20-20-315-010-0000 20-20-315-010-0000 20-20-315-010-0000 20-20-315-010-0000 20-29-430-0000 20-29-430-0000 20-29-430-0000 20-29-430-0000 20-29-431-00000 20-29-431-00000 20-29-431-00000 20-29-431-00000 20-29-431-00000 20-29-431-00000 20-29-431-00000 20-29-431-00000 20-28-321-011-00000 20-28-321-011-00000 20-28-321-011-00000 20-28-331-0000000 20-28-331-0000000000000000000000000000000000 | 2015 W 69TH ST 6723 S THROOP ST 7725 S NORMAL AVE 412 W WINNECONNA PKWY 7821 S HALSTED ST 1319 W 79TH ST 7925 S EMERALD AVE 7641 S NORMAL AVE 2725 Y ASHLAND AVE 8039 S PARNELL AVE 1272 W 74TH ST 6827 S ELIZABETH ST 6827 S ELIZABETH ST 1641 W 69TH ST 1641 W 69TH ST 1641 W 69TH ST 1641 W 69TH ST 1719 S FIELDING AVE 7713 S RACINE AVE 7713 S RACINE AVE 7713 S RACINE AVE 7713 S RACINE AVE 7713 S PASHLATED ST 7825 S HALSTED ST 7825 S HALSTED ST 7825 S HALSTED ST 7837 S ABERDEEN ST 7619 S EGGLESTON AVE 7701 S FIELDING AVE 7713 S FIELDING AVE 7713 S FIELDING ST 7827 S HALSTED ST 7827 S ABERDEEN ST 7619 S EGGLESTON AVE 7701 S FIELDING AVE 7701 S FARNELL AVE | Owned by City | RS-3 RT-4 B1-3 B1-2 RS-3 RT-4 B3-1 RS-3 RS-2 RS-3 RS-3 RS-3 RS-3 RS-3 RS-3 B1-2 B1-2 B1-1 RS-3 B1-3 B1-3 B1-3 B1-3 B1-3 B1-3 B1-3 B1 | 17 WEST ENGLEWOOD 17 GREATER GRAND CROSSING 17 GREATER GRAND CROSSING 17 GREATER GRAND CROSSING 17 AUBURN GRESHAM 17 AUBURN GRESHAM 17 AUBURN GRESHAM 18 GREATER GRAND CROSSING 17 WEST ENGLEWOOD 17 CHATHAM 19 WEST ENGLEWOOD 17 AUBURN GRESHAM 18 AUBURN GRESHAM 19 AUBURN GRESHAM 19 AUBURN GRESHAM 19 AUBURN GRESHAM 10 AUBURN GRESHAM 10 AUBURN GRESHAM 11 AUBURN GRESHAM 17 AUBURN GRESHAM 18 AUBURN GRESHAM 19 AUBURN GRESHAM 19 AUBURN GRESHAM 19 AUBURN GRESHAM 19 AUBURN GRESHAM 10 AUBURN GRESHAM 10 AUBURN GRESHAM 11 AU | Verified Unverified | 10/11/2017 |
| 20-19-327-018-0000 20-20-306-011-0000 20-28-319-006-0000 20-28-320-013-0000 20-28-321-008-0000 20-32-105-004-0000 20-33-101-012-0000 20-33-101-012-0000 20-33-112-018-0000 20-29-115-009-0000 20-29-129-031-0000 20-20-315-010-0000 20-20-315-010-0000 20-20-315-020-0000 20-29-310-0000 20-29-310-0000 20-29-310-0000 20-29-310-0000 20-29-410-0000 20-29-410-0000 20-29-410-0000 20-28-318-010-0000 20-28-318-010-0000 20-28-318-010-0000 20-28-318-010-0000 20-28-318-010-0000 20-28-318-010-0000 20-28-318-010-0000 20-28-318-010-0000 20-28-318-010-0000 20-28-318-010-0000 20-28-318-010-0000 20-28-318-010-0000 20-28-318-010-0000 20-28-318-010-0000 20-28-318-010-0000 20-28-318-010-0000 20-38-318-010-0000 20-38-318-010-0000 20-38-318-010-0000 20-38-318-010-0000 20-38-318-010-0000 20-38-318-010-0000 20-38-318-010-0000 20-38-318-010-0000 20-38-318-010-0000 20-38-318-010-0000 20-38-318-010-0000 20-38-318-010-0000 20-38-318-010-0000 20-38-318-010-0000 20-38-318-010-0000 | 2015 W 69TH ST 6723 S THROOP ST 7725 S NORMAL AVE 412 W WINNECONNA PKWY 7821 S HALSTED ST 1319 W 79TH ST 7925 S EMERALD AVE 7641 S NORMAL AVE 2757 S ASHLAND AVE 8039 S PARNELL AVE 1272 W 74TH ST 6827 S ELIZABETH ST 6827 S ELIZABETH ST 1641 W 69TH ST 1641 W 69TH ST 1641 W 69TH ST 16741 S ADA ST 852 W 79TH ST 934 W 79TH ST 934 W 79TH ST 7719 S PIELDING AVE 7449 S ASHLAND AVE 7713 S RACINE AVE 7713 S RACINE AVE 7713 S PASTED ST 7805 S HALSTED ST 7825 S HALSTED ST 7845 S HALSTED ST 7845 S HALSTED ST 787 W 79TH ST 7737 S ABERDEEN ST 7619 S EGGLESTON AVE 7731 S FEGLING OVE | Owned by City | RS-3 RT-4 B1-3 B1-2 RS-3 RT-4 B3-1 RS-3 RS-2 RS-3 RS-3 RS-3 B1-2 B1-2 B1-2 RT-4 M2-2 B1-1 RS-3 B1-3 B1-3 B1-3 B1-3 B1-3 B1-3 B1-3 RT-4 RT-4 RT-4 RS-3 RS-2 | 17 WEST ENGLEWOOD 17 GREATER GRAND CROSSING 17 GREATER GRAND CROSSING 17 AUBURN GRESHAM 17 AUBURN GRESHAM 17 AUBURN GRESHAM 17 GREATER GRAND CROSSING 17 WEST ENGLEWOOD 17 AUBURN GRESHAM 18 AUBURN GRESHAM 19 AUBURN GRESHAM 19 AUBURN GRESHAM 17 AUBURN GRESHAM 17 AUBURN GRESHAM 18 AUBURN GRESHAM 19 AUBURN GRESHAM 10 AUBURN GRESHAM 11 AUB | Verified Unverified | 10/11/2017 |
| 20-19-327-018-0000 20-20-306-011-0000 20-28-319-006-0000 20-28-321-008-0000 20-28-321-008-0000 20-28-321-008-0000 20-32-105-004-0000 20-33-101-012-0000 20-28-312-009-0000 20-29-115-009-0000 20-29-115-009-0000 20-29-115-009-0000 20-29-130-10000 20-20-315-000000 20-29-318-00000 20-29-318-0000 20-29-318-0000 20-29-318-0000 20-29-318-0000 20-29-318-0000 20-29-318-0000 20-29-318-00000 20-29-318-0000 20-29-318-0000 20-29-318-0000 20-29-318-0000 20-29-318-0000 20-29-318-0000 20-29-318-0000 20-29-318-0000 20-28-321-011-0000 20-28-321-011-0000 20-28-318-001-0000 20-28-318-001-0000 20-28-318-001-0000 20-28-318-001-0000 20-28-318-001-0000 20-28-318-001-0000 20-28-318-001-0000 20-28-318-001-0000 20-28-318-001-0000 20-28-318-001-0000 20-28-318-001-0000 20-28-318-001-0000 20-28-318-001-0000 20-28-318-001-0000 20-28-318-001-0000 20-28-318-001-0000 20-29-129-025-0000 20-19-336-009-0000 | 2015 W 69TH ST 6723 S THROOP ST 7725 S NORMAL AVE 412 W WINNECONNA PKWY 7821 S HALSTED ST 1319 W 79TH ST 7925 S EMERALD AVE 7641 S NORMAL AVE 8039 S PARNELL AVE 8039 S PARNELL AVE 1272 W 74TH ST 6814 S ELIZABETH ST 6821 S ELIZABETH ST 1214 W 69TH ST 1641 W 69TH ST 1641 W 69TH ST 1641 W 69TH ST 1641 W 69TH ST 1719 S PELDING AVE 7719 S PEDRIA ST 7719 S PARNELL AVE 7710 S PEORIA ST 7809 S HALSTED ST 7809 S HALSTED ST 7805 S HALSTED ST 7815 S ABERDEEN ST 7619 S EGGLESTON AVE 7701 S PEGDING AVE 7711 S PEGDING AVE 7710 S PEGDING ST 7710 S PEDRIA ST 7 | Owned by City | RS-3 RT-4 B1-3 B1-2 RS-3 RT-4 B3-1 RS-3 RS-3 RS-3 RS-3 RS-3 B1-2 RT-4 M2-2 RT-4 M2-2 RT-4 M2-2 RT-4 RS-3 RS-3 RS-3 RS-3 RS-3 RS-3 RS-3 RS-3 | 17 WEST ENGLEWOOD 17 GREATER GRAND CROSSING 17 GREATER GRAND CROSSING 17 GREATER GRAND CROSSING 17 AUBURN GRESHAM 17 AUBURN GRESHAM 17 AUBURN GRESHAM 18 GREATER GRAND CROSSING 17 WEST ENGLEWOOD 17 AUBURN GRESHAM 18 AUBURN GRESHAM 19 AUBURN GRESHAM 17 AUBURN GRESHAM 17 AUBURN GRESHAM 18 AUBURN GRESHAM 19 AUBURN GRESHAM 19 AUBURN GRESHAM 19 AUBURN GRESHAM 10 AUBURN GRESHAM 11 AUBURN GRESHA | Verified Unverified | 10/11/2017 |
| 20-19-327-018-0000 20-20-306-011-0000 20-28-319-006-0000 20-28-321-008-0000 20-28-321-008-0000 20-28-321-008-0000 20-28-31-010-0000 20-28-31-010-0000 20-28-31-010-0000 20-29-115-009-0000 20-29-115-009-0000 20-29-115-009-0000 20-29-115-009-0000 20-29-115-009-0000 20-29-115-009-0000 20-29-115-009-0000 20-29-115-009-0000 20-29-110-0000 20-29-110-0000 20-29-110-0000 20-29-110-0000 20-29-110-0000 20-29-110-0000 20-29-110-0000 20-29-110-0000 20-29-110-0000 20-29-110-0000 20-29-110-0000 20-29-110-0000 20-29-110-0000 20-29-110-0000 20-29-110-0000 20-29-110-0000 20-29-110-0000 20-29-110-0000 20-29-110-0000 20-29-110-0000 20-29-110-0000 20-29-110-0000 20-29-110-0000 20-29-110-0000 20-29-110-0000 20-29-110-0000 20-29-110-0000 20-29-110-0000 20-29-110-0000 20-29-110-0000 20-19-110-313-0000000 20-19-110-313-0000000 | 2015 W 69TH ST 6723 S THROOP ST 7725 S NORMAL AVE 412 W WINNECONNA PKWY 7821 S HALSTED ST 1319 W 79TH ST 7925 S EMERALD AVE 7641 S NORMAL AVE 2757 S ASHLAND AVE 8039 S PARNELL AVE 1272 W 74TH ST 6827 S ELIZABETH ST 16214 W 69TH ST 1641 W 69TH ST 1641 W 69TH ST 16741 S ADA ST 852 W 79TH ST 838 W 79TH ST 934 W 79TH ST 934 W 79TH ST 7719 S PIELDING AVE 7449 S ASHLAND AVE 7713 S RACINE AVE 7713 S RACINE AVE 7713 S PACINE ST 7885 S HALSTED ST 7885 S HALSTED ST 7887 S HALSTED ST 787 W 79TH ST 7737 S ABERDEEN ST 7619 S EGGLESTON AVE 7731 S FEGLING AVE 7931 S PARNELL AVE 1221 W 73RD PL 2039 W 70TH ST | Owned by City | RS-3 RT-4 B1-3 B1-2 RS-3 RT-4 B3-1 RS-3 RS-3 RS-3 RS-3 B1-2 B1-2 RT-4 M2-2 B1-1 RS-3 B1-3 B1-3 B1-3 B1-3 RS-3 RS-3 RS-3 RS-3 RS-3 RS-3 RS-3 RS | 17 WEST ENGLEWOOD 17 GREATER GRAND CROSSING 17 GREATER GRAND CROSSING 17 GREATER GRAND CROSSING 17 AUBURN GRESHAM 17 AUBURN GRESHAM 17 AUBURN GRESHAM 18 GREATER GRAND CROSSING 17 WEST ENGLEWOOD 19 WEST ENGLEWOOD 17 WEST ENGLEWOOD 17 WEST ENGLEWOOD 17 WEST ENGLEWOOD 18 WEST ENGLEWOOD 19 WEST ENGLEWOOD 17 WEST ENGLEWOOD 17 WEST ENGLEWOOD 17 WEST ENGLEWOOD 18 WEST ENGLEWOOD 19 WEST ENGLEWOOD 17 AUBURN GRESHAM 17 AUBURN GRESHAM 18 AUBURN GRESHAM 19 AUBURN GRESHAM 19 AUBURN GRESHAM 17 AUBURN GRESHAM 17 AUBURN GRESHAM 18 AUBURN GRESHAM 19 AUBURN GRESHAM 17 AUBURN GRESHAM 17 AUBURN GRESHAM 18 AUBURN GRESHAM 19 AUBURN GRESHAM 17 AUBURN GRESHAM 18 AUBURN GRESHAM 19 AUBURN GRESHAM 17 AUBURN GRESHAM 18 AUBURN GRESHAM 19 AUBURN GRESHAM 19 AUBURN GRESHAM 17 AUBURN GRESHAM 18 AUBURN GRESHAM 19 AUBURN GRESHAM 19 AUBURN GRESHAM 17 AUBURN GRESHAM 17 AUBURN GRESHAM 18 AUBURN GRESHAM 19 AUBURN GRESHAM 19 AUBURN GRESHAM 17 AUBURN GRESHAM 18 AUBURN GRESHAM 19 AUBURN GRESHAM 10 AUBURN GRESHAM 19 AUBURN GRESHAM 10 AUBURN GRESHA | Verified Unverified | 10/11/2017 |
| 20-19-327-018-0000 20-20-306-011-0000 20-28-319-006-0000 20-28-321-008-0000 20-28-321-008-0000 20-28-321-008-0000 20-28-312-009-0000 20-28-312-009-0000 20-28-312-009-0000 20-29-115-009-0000 20-29-115-009-0000 20-29-130-0000 20-20-315-010-0000 20-20-315-010-0000 20-20-315-020-0000 20-29-430-028-0000 20-29-430-032-0000 20-29-430-030-0000 20-29-431-0000 20-28-318-010-0000 20-28-318-010-0000 20-28-318-001-0000 20-28-318-001-0000 20-28-318-001-0000 20-28-318-001-0000 20-28-318-001-0000 20-28-318-001-0000 20-28-318-001-0000 20-28-318-001-0000 20-28-318-001-0000 20-28-318-001-0000 20-28-318-001-0000 20-28-318-001-0000 20-28-318-001-0000 20-29-129-025-0000 20-29-139-025-0000 20-29-139-025-0000 20-19-336-009-0000 20-19-336-009-0000 20-19-412-020-0000 20-19-412-020-0000 20-19-413-038-0000 20-19-413-038-0000 20-19-413-038-0000 | 2015 W 69TH ST 6723 S THROOP ST 7725 S NORMAL AVE 412 W WINNECONNA PKWY 7821 S HALSTED ST 1319 W 79TH ST 7925 S EMERALD AVE 7641 S NORMAL AVE 2757 S ASHLAND AVE 8039 S PARNELL AVE 1272 W 74TH ST 6827 S ELIZABETH ST 1214 W 69TH ST 1214 W 69TH ST 1641 W 69TH ST 1641 W 69TH ST 1641 W 69TH ST 1719 S PIELDING AVE 7449 S ASHLAND AVE 7449 S ASHLAND AVE 7713 S RACINE AVE 7713 S RACINE AVE 7713 S PARSELL ST 7825 S HALSTED ST 7825 S HALSTED ST 7827 S ABERDEEN ST 7619 S EGGLESTON AVE 7701 S PEGNIA ST 7827 S ABERDEEN ST 7619 S EGGLESTON AVE 7701 S PEGNIA ST 7827 S ABERDEEN ST 7619 S EGGLESTON AVE 7701 S PEGNIA ST 7827 S ABERDEEN ST 7619 S EGGLESTON AVE 7701 S PEGNIA ST 7827 S ABERDEEN ST 7619 S EGGLESTON AVE 7701 S PEGNIA ST 7827 S ABERDEEN ST 7619 S EGGLESTON AVE 7701 S PERMELL AVE 1221 W 73RD PL 2039 W 70TH ST 2029 W 69TH ST 6802 S HERMITAGE AVE 1716 W 69TH ST 1653 W 69TH ST | Owned by City | RS-3 RT-4 B1-3 B1-2 RS-3 RT-4 B3-1 RS-3 RS-2 RS-3 RS-3 RS-3 RS-3 B1-2 B1-2 B1-1 RS-3 B1-3 B1-3 B1-3 B1-3 B1-3 B1-3 B1-3 RT-4 RT-4 RT-4 RT-4 RT-4 RS-3 RS-3 RS-3 RS-3 RS-3 RS-3 RS-3 RS-3 | 17 WEST ENGLEWOOD 17 GREATER GRAND CROSSING 17 GREATER GRAND CROSSING 17 AUBURN GRESHAM 17 AUBURN GRESHAM 17 AUBURN GRESHAM 17 AUBURN GRESHAM 17 GREATER GRAND CROSSING 17 WEST ENGLEWOOD 17 CHATHAM 17 WEST ENGLEWOOD 17 AUBURN GRESHAM 18 AUBURN GRESHAM 19 AUBURN GRESHAM 19 AUBURN GRESHAM 17 AUBURN GRESHAM 17 AUBURN GRESHAM 18 AUBURN GRESHAM 19 AUBURN GRESHAM 19 AUBURN GRESHAM 19 AUBURN GRESHAM 19 AUBURN GRESHAM 10 AUBURN GRESHAM 11 AUBURN GRE | Verified Unverified | 10/11/2017 |
| 20-19-327-018-0000 20-20-306-011-0000 20-28-319-006-0000 20-28-320-013-0000 20-28-321-008-0000 20-32-105-004-0000 20-33-101-012-0000 20-33-101-012-0000 20-33-112-018-0000 20-29-115-009-0000 20-29-129-031-0000 20-20-315-010-0000 20-20-315-010-0000 20-20-315-020-0000 20-29-340-028-0000 20-29-340-028-0000 20-29-428-030-0000 20-29-428-030-0000 20-29-428-030-0000 20-29-421-017-0000 20-28-321-010-0000 20-28-321-010-0000 20-28-321-010-0000 20-28-321-010-0000 20-28-321-010-0000 20-28-321-010-0000 20-28-318-010-0000 20-28-318-010-0000 20-28-318-010-0000 20-28-318-010-0000 20-28-318-010-0000 20-28-318-010-0000 20-28-318-010-0000 20-29-19-025-0000 20-19-336-009-0000 20-19-336-009-0000 20-19-413-038-0000 20-19-413-038-0000 20-19-413-038-0000 20-19-412-00000 20-19-412-00000 20-19-412-00000 20-19-412-00000 20-19-412-00000 20-19-412-00000 20-19-412-00000 | 2015 W 69TH ST 6723 S THROOP ST 7725 S NORMAL AVE 412 W WINNECONNA PKWY 7821 S HALSTED ST 1319 W 79TH ST 7925 S EMERALD AVE 7641 S NORMAL AVE 8039 S PARNELL AVE 1272 W 74TH ST 6827 S ELIZABETH ST 6827 S ELIZABETH ST 1641 W 69TH ST 1719 S FIELDING AVE 7713 S RACINE AVE 7719 S FIELDING AVE 7713 S RACINE AVE 7710 S PEORIA ST 7809 S HALSTED ST 7825 S HALSTED ST 7825 S HALSTED ST 7835 S HALSTED ST 7837 S PARSELD ST 7845 S HALSTED ST 787 S S EGGLESTON AVE 7701 S FIELDING AVE 7701 S FIELDING AVE 7701 S FIELDING AVE 7713 S PARNELL AVE 1221 W 73RD PL 1229 W 69TH ST 6802 S HERMITAGE AVE 1716 W 69TH ST | Owned by City | RS-3 RT-4 B1-3 B1-2 RS-3 RT-4 B3-1 RS-3 RS-2 RS-3 RS-3 RS-3 B1-2 B1-2 B1-2 RT-4 RS-3 B1-3 B1-3 B1-3 B1-3 B1-3 B1-3 B1-3 B1 | 17 WEST ENGLEWOOD 17 GREATER GRAND CROSSING 17 GREATER GRAND CROSSING 17 AUBURN GRESHAM 17 AUBURN GRESHAM 17 AUBURN GRESHAM 17 GREATER GRAND CROSSING 17 WEST ENGLEWOOD 17 AUBURN GRESHAM 18 AUBURN GRESHAM 18 AUBURN GRESHAM 18 AUBURN GRESHAM 19 AUBURN GRESHAM 19 AUBURN GRESHAM 19 AUBURN GRESHAM 10 AUB | Verified Unverified | 10/11/2017 |
| 20-19-327-018-0000 20-20-306-011-0000 20-28-319-006-0000 20-28-321-008-0000 20-28-321-008-0000 20-28-321-008-0000 20-38-101-010000 20-38-101-012-0000 20-28-312-009-0000 20-39-112-018-0000 20-29-131-018-0000 20-20-315-010-0000 20-20-315-000000 20-20-315-000000 20-29-310-0000 20-29-310-0000 20-29-310-0000 20-29-310-0000 20-29-310-0000 20-29-310-0000 20-29-310-0000 20-29-310-0000 20-29-310-0000 20-29-310-0000 20-29-310-0000 20-29-310-0000 20-29-310-0000 20-29-310-0000 20-29-310-0000 20-29-310-0000 20-29-310-0000 20-29-310-0000 20-29-310-0000 20-33-310-001-0000 20-33-310-001-0000 20-33-310-001-0000 20-33-310-001-0000 20-33-310-0000 20-39-310-012-0000 20-39-310-012-0000 20-39-310-012-0000 20-39-310-012-0000 20-39-310-012-0000 20-39-310-012-0000 20-39-313-009-0000 20-39-412-020-0000 20-39-412-020-0000 20-39-412-020-0000 20-19-412-020-0000 20-19-412-03-0000 20-19-412-03-0000 20-19-412-00000 20-19-412-00000 20-19-412-000000 20-19-412-000000 | 2015 W 69TH ST 6723 S THROOP ST 7725 S NORMAL AVE 412 W WINNECONNA PKWY 7821 S HALSTED ST 1319 W 79TH ST 7925 S EMERALD AVE 7641 S NORMAL AVE 7641 S NORMAL AVE 7257 S ASHLAND AVE 8039 S PARNELL AVE 1272 W 74TH ST 6814 S ELIZABETH ST 68214 S ELIZABETH ST 16214 W 69TH ST 1641 W 69TH ST 1641 W 69TH ST 1641 W 79TH ST 934 W 79TH ST 934 W 79TH ST 934 W 79TH ST 934 W 79TH ST 7719 S FIELDING AVE 7713 S RACINE AVE 7713 S RACINE AVE 7713 S FALSTED ST 7809 S HALSTED ST 7809 S HALSTED ST 7809 S HALSTED ST 7815 S HALSTED ST 7825 S HALSTED ST 7835 S HALSTED ST 7815 S GGLESTON AVE 7931 S PARNELL AVE 1221 W 73RD PL 1221 W 73RD PL 1222 W 69TH ST 1632 W 69TH ST 1633 W 69TH ST 1643 W 69TH ST 1643 W 69TH ST 1643 W 69TH ST 1643 W 69TH ST 1714 S RACINE AVE | Owned by City | RS-3 RT-4 B1-3 B1-2 RS-3 RT-4 B3-1 RS-3 RS-3 RS-3 RS-3 B1-2 B1-2 RT-4 M2-2 B1-1 RS-3 B1-3 B1-3 B1-3 B1-3 RS-3 RS-3 RS-3 RS-3 RS-3 RS-3 RS-3 RS | 17 WEST ENGLEWOOD 17 GREATER GRAND CROSSING 17 GREATER GRAND CROSSING 17 GREATER GRAND CROSSING 17 AUBURN GRESHAM 17 AUBURN GRESHAM 17 AUBURN GRESHAM 18 GREATER GRAND CROSSING 17 WEST ENGLEWOOD 19 WEST ENGLEWOOD 17 WEST ENGLEWOOD 17 WEST ENGLEWOOD 17 WEST ENGLEWOOD 18 WEST ENGLEWOOD 19 WEST ENGLEWOOD 17 WEST ENGLEWOOD 17 WEST ENGLEWOOD 17 AUBURN GRESHAM 17 AUBURN GRESHAM 18 AUBURN GRESHAM 19 AUBURN GRESHAM 19 AUBURN GRESHAM 17 AUBURN GRESHAM 18 AUBURN GRESHAM 19 AUBURN GRESHAM 19 AUBURN GRESHAM 17 AUBURN GRESHAM 18 AUBURN GRESHAM 19 AUBURN GRESHAM 19 AUBURN GRESHAM 17 AUBURN GRESHAM 17 AUBURN GRESHAM 18 AUBURN GRESHAM 19 AUBURN GRESHAM 19 AUBURN GRESHAM 17 AUBURN GRESHAM 18 AUBURN GRESHAM 19 AUBURN GRESHAM 19 AUBURN GRESHAM 19 AUBURN GRESHAM 10 AUBURN GRESHAM 11 AUBURN GRESHAM 17 AUBURN GRESHAM 18 AUBURN GRESHAM 19 AUBURN GRESHAM | Verified Unverified | 10/11/2017 |
| 20-19-327-018-0000 20-20-306-011-0000 20-28-319-006-0000 20-28-321-008-0000 20-28-321-008-0000 20-28-321-008-0000 20-31-105-004-0000 20-33-101-012-0000 20-33-112-018-0000 20-29-115-009-0000 20-29-129-031-0000 20-29-131-010-0000 20-20-315-010-0000 20-20-315-020-0000 20-29-310-0000 20-29-310-0000 20-29-310-0000 20-29-310-0000 20-29-310-0000 20-29-310-0000 20-29-310-0000 20-29-310-0000 20-28-311-0000 20-28-311-0000 20-28-311-0000 20-28-311-00000 20-28-311-0000 20-28-311-0000 20-28-311-0000 20-28-311-0000 20-315-010-0000 20-315-010-0000 20-315-010-0000 20-315-010-0000 20-315-010-0000 20-315-010-0000 20-315-010-0000 20-315-010-0000 20-315-010-0000 20-315-010-0000 20-315-010-0000 20-315-010-0000 20-315-010-0000 20-315-010-0000 20-315-010-0000 20-315-010-0000 20-315-010-0000 20-315-010-0000 20-315-010-0000 20-315-010-0000 20-315-010-0000 20-315-010-0000 20-315-010-0000 20-315-010-0000 20-315-010-0000 20-315-010-0000 20-315-010-0000 20-315-010-0000 20-315-010-0000 20-315-010-0000 20-315-010-0000 20-315-010-0000 20-315-010-0000 20-315-010-0000 20-315-010-0000 20-315-010-0000 20-315-010-0000 20-315-010-0000 20-315-010-0000 20-315-010-0000 20-315-010-0000 20-315-010-0000 20-315-010-0000 20-315-010-0000 20-315-010-0000 20-315-010-0000 20-315-010-0000 20-315-010-0000 20-315-010-0000 20-315-010-0000 20-315-010-0000 20-315-010-0000 20-315-010-0000 20-315-010-0000 20-315-010-0000 20-315-010-0000 20-315-010-0000 20-315-010-0000 20-315-010-0000 20-315-010-0000 20-315-010-0000 20-315-010-0000 20-315-010-0000 20-315-010-0000 20-315-010-0000 20-315-010-0000 20-315-010-0000 20-315-010-0000 20-315-010-0000 20-315-010-0000 20-315-010-0000 20-315-010-0000 20-315-010-0000 20-315-010-0000 20-315-010-0000 20-315-010-0000 20-315-010-0000 20-315-010-0000 20-315-010-0000 20-315-010-0000 20-315-010-0000 20-315-010-0000 20-315-010-0000 20-315-010-0000 | 2015 W 69TH ST 6723 S THROOP ST 7725 S NORMAL AVE 412 W WINNECONNA PKWY 7821 S HALSTED ST 1319 W 79TH ST 7925 S EMERALD AVE 7641 S NORMAL AVE 2757 S ASHLAND AVE 8039 S PARNELL AVE 1272 W 74TH ST 6827 S ELIZABETH ST 1214 W 69TH ST 1214 W 69TH ST 1641 W 69TH ST 1641 W 69TH ST 1641 W 69TH ST 1719 S PIELDING AVE 7449 S ASHLAND AVE 7449 S ASHLAND AVE 7449 S ASHLAND AVE 7449 S ASHLAND AVE 7713 S RACINE AVE 7713 S FROEIN ST 7809 S HALSTED ST 7809 S HALSTED ST 7809 S HALSTED ST 7810 S POENIA ST 7827 S ABRDEEN ST 7619 S EGGLESTON AVE 7701 S PEGNIA ST 7619 S EGGLESTON AVE 7701 S FERDING AVE 7701 S PEGNIA ST 7619 S EGGLESTON AVE 7701 S PEGNIA ST 7619 S EGGLESTON AVE 7701 S PEGNIE ST 7619 S EGGLESTON AVE 7701 S PERMELL AVE 1221 W 73RD PL 2039 W 70TH ST 1603 W 69TH ST 1633 W 69TH ST 1633 W 69TH ST 1633 W 69TH ST 1653 W 69TH ST 1653 W 69TH ST 1653 W 69TH ST | Owned by City | RS-3 RT-4 B1-3 B1-2 RS-3 RT-4 B3-1 RS-3 RS-2 RS-3 RS-3 RS-3 RS-3 B1-2 B1-2 B1-1 RS-3 B1-3 B1-3 B1-3 B1-3 B1-3 B1-3 B1-3 B1 | 17 WEST ENGLEWOOD 17 GREATER GRAND CROSSING 17 GREATER GRAND CROSSING 17 AUBURN GRESHAM 17 AUBURN GRESHAM 17 AUBURN GRESHAM 17 AUBURN GRESHAM 17 GREATER GRAND CROSSING 17 WEST ENGLEWOOD 17 CHATHAM 17 WEST ENGLEWOOD 17 AUBURN GRESHAM 17 ENGLEWOOD 17 GREATER GRAND CROSSING 17 GREATER GRAND CROSSING 17 GREATER GRAND CROSSING 17 GREATER GRAND CROSSING 17 CHATHAM 17 WEST ENGLEWOOD | Verified Unverified | 10/11/2017 |
| 20-19-327-018-0000 20-20-306-011-0000 20-28-319-006-0000 20-28-320-013-0000 20-28-321-008-0000 20-32-105-004-0000 20-33-101-012-0000 20-33-101-012-0000 20-33-112-018-0000 20-29-115-009-0000 20-29-115-009-0000 20-20-315-010-0000 20-20-315-010-0000 20-20-315-020-0000 20-29-310-0000 20-29-310-0000 20-29-310-0000 20-29-310-0000 20-29-310-0000 20-29-310-0000 20-29-310-0000 20-29-310-0000 20-29-310-0000 20-29-310-0000 20-29-310-0000 20-29-310-0000 20-29-310-0000 20-29-310-0000 20-29-310-0000 20-29-310-0000 20-29-310-0000 20-29-310-0000 20-39-310-0000 20-39-310-0000 20-39-310-0000 20-39-310-0000 20-39-310-0000 20-39-310-0000 20-39-310-0000 20-39-310-0000 20-39-310-0000 20-39-310-0000 20-39-310-0000 20-39-310-0000 20-39-310-0000 20-39-310-0000 20-39-310-0000 20-39-310-0000 20-39-310-0000 20-39-310-0000 20-39-310-0000 20-39-310-0000 20-39-310-0000 20-39-310-0000 20-39-310-0000 20-39-310-0000 20-39-310-0000 20-39-310-0000 20-39-310-0000 20-39-310-0000 20-39-310-0000 20-39-310-0000 20-39-310-0000 20-39-310-0000 20-39-310-0000 20-39-310-0000 20-39-310-0000 20-39-310-0000 20-39-310-0000 20-39-310-0000 20-39-310-0000 20-39-310-0000 20-39-310-0000 | 2015 W 69TH ST 6723 S THROOP ST 7725 S NORMAL AVE 412 W WINNECONNA PKWY 7821 S HALSTED ST 1319 W 79TH ST 7925 S EMERALD AVE 7641 S NORMAL AVE 8039 S PARNELL AVE 1272 W 74TH ST 6827 S ELIZABETH ST 6827 S ELIZABETH ST 1641 W 69TH ST 1719 S FIELDING AVE 7713 S ARCINE AVE 7719 S FIELDING AVE 7713 S RACINE AVE 7710 S PEORIA ST 7809 S HALSTED ST 7825 S HALSTED ST 7825 S HALSTED ST 7835 S HALSTED ST 7837 S PARSELL AVE 1721 S PERCENT ST 1721 S FIELDING AVE 7713 S FIELDING AVE 7713 S FIELDING AVE 7713 S FIELDING AVE 7713 S PEORIA ST 7809 S HALSTED ST 7825 S HALSTED ST 7835 S HALSTED ST 7835 S HALSTED ST 7845 S HALSTED ST 7879 S FIELDING AVE 7713 S PERCENT ST 1691 S EGGLESTON AVE 7701 S FIELDING AVE 1721 S PERCENT ST 6802 S HERMITAGE AVE 1716 W 69TH ST 1653 W 69TH ST 1653 W 69TH ST 1653 W 69TH ST 1714 S RACINE AVE 1045 W 79TH ST | Owned by City | RS-3 RT-4 B1-3 B1-2 RS-3 RT-4 B3-1 RS-3 RS-2 RS-3 RS-3 RS-3 RS-3 B1-2 B1-2 B1-1 RS-3 B1-3 B1-3 B1-3 B1-3 B1-3 B1-3 RT-4 RT-4 RT-4 RT-4 RS-3 RS-3 RS-3 RS-3 RS-3 RS-3 RS-3 RS-3 | 17 WEST ENGLEWOOD 17 GREATER GRAND CROSSING 17 GREATER GRAND CROSSING 17 GREATER GRAND CROSSING 17 AUBURN GRESHAM 17 AUBURN GRESHAM 17 AUBURN GRESHAM 17 GREATER GRAND CROSSING 17 WEST ENGLEWOOD 17 AUBURN GRESHAM 17 WEST ENGLEWOOD 17 AUBURN GRESHAM 18 WEST ENGLEWOOD 17 AUBURN GRESHAM | Verified Unverified | 10/11/2017 |
| 20-19-327-018-0000 20-20-306-011-0000 20-28-319-006-0000 20-28-321-008-0000 20-28-321-008-0000 20-28-321-008-0000 20-31-105-004-0000 20-33-101-012-0000 20-28-312-009-0000 20-29-131-018-0000 20-29-131-018-0000 20-29-131-018-0000 20-29-131-018-0000 20-29-131-018-0000 20-29-131-020-0000 20-29-130-0000 20-29-130-0000 20-29-130-0000 20-29-130-0000 20-29-130-0000 20-29-130-0000 20-29-130-0000 20-29-130-0000 20-29-130-0000 20-29-130-0000 20-29-130-0000 20-29-130-0000 20-28-321-0000 20-28-321-010-0000 20-28-321-010-0000 20-28-321-010-0000 20-28-321-010-0000 20-28-331-0000 20-28-331-0000 20-39-109-0000 20-39-109-0000 20-39-109-0000 20-39-109-0000 20-39-109-0000 20-39-109-0000 20-39-109-0000 20-19-323-009-0000 20-19-323-009-0000 20-19-412-020-0000 20-19-412-020-0000 20-19-422-003-0000 20-19-422-003-0000 20-19-422-003-0000 20-19-425-041-0000 20-29-318-040-0000 20-29-318-040-0000 20-29-318-040-0000 20-29-318-040-0000 | 2015 W 69TH ST 6723 S THROOP ST 7725 S NORMAL AVE 412 W WINNECONNA PKWY 7821 S HALSTED ST 1319 W 79TH ST 7925 S EMERALD AVE 7641 S NORMAL AVE 7641 S NORMAL AVE 7257 S ASHLAND AVE 8039 S PARNELL AVE 1272 W 74TH ST 6814 S ELIZABETH ST 16214 W 69TH ST 1641 W 69TH ST 1641 W 69TH ST 1641 W 79TH ST 334 W 79TH ST 334 W 79TH ST 334 W 79TH ST 7719 S PIELDING AVE 7713 S RACINE AVE 7713 S RACINE AVE 7713 S FALIAND AVE 7713 S PARNELL ST 7809 S HALSTED ST 7809 S HALSTED ST 7815 S HALSTED ST 7825 S HALSTED ST 7835 S HALSTED ST 7815 S EGGLESTON AVE 7713 S PARNELL AVE 1221 W 73RD PL 12039 W 70TH ST 1229 W 69TH ST 1630 W 69TH ST 1630 W 69TH ST 1643 W 69TH ST | Owned by City | RS-3 RT-4 B1-3 B1-2 RS-3 RS-2 RS-3 RS-3 RS-3 RS-3 B1-2 B1-2 B1-2 RT-4 M2-2 B1-1 RS-3 B1-3 B1-3 B1-3 B1-3 B1-3 B1-3 RT-4 RS-3 RS-3 RS-3 RS-3 RS-3 RS-3 RS-3 RS-3 | 17 WEST ENGLEWOOD 17 GREATER GRAND CROSSING 17 GREATER GRAND CROSSING 17 GREATER GRAND CROSSING 17 AUBURN GRESHAM 17 AUBURN GRESHAM 17 AUBURN GRESHAM 18 GREATER GRAND CROSSING 17 WEST ENGLEWOOD 17 AUBURN GRESHAM 17 WEST ENGLEWOOD 17 AUBURN GRESHAM 17 WEST ENGLEWOOD 17 WEST ENGLEWOOD 17 AUBURN GRESHAM 17 WEST ENGLEWOOD 17 AUBURN GRESHAM 17 WEST ENGLEWOOD 17 AUBURN GRESHAM 17 GREATER GRAND CROSSING | Verified Unverified | 10/11/2017 |
| 20-19-327-018-0000 20-20-306-011-0000 20-28-319-006-0000 20-28-320-013-0000 20-28-321-008-0000 20-32-105-004-0000 20-33-101-012-0000 20-33-101-012-0000 20-33-112-018-0000 20-29-115-009-0000 20-29-115-009-0000 20-20-315-010-0000 20-20-315-010-0000 20-20-315-020-0000 20-29-310-0000 20-29-310-0000 20-29-310-0000 20-29-310-0000 20-29-310-0000 20-29-310-0000 20-29-310-0000 20-29-310-0000 20-29-310-0000 20-29-310-0000 20-29-310-0000 20-29-310-0000 20-29-310-0000 20-29-310-0000 20-29-310-0000 20-29-310-0000 20-29-310-0000 20-29-310-0000 20-39-310-0000 20-39-310-0000 20-39-310-0000 20-39-310-0000 20-39-310-0000 20-39-310-0000 20-39-310-0000 20-39-310-0000 20-39-310-0000 20-39-310-0000 20-39-310-0000 20-39-310-0000 20-39-310-0000 20-39-310-0000 20-39-310-0000 20-39-310-0000 20-39-310-0000 20-39-310-0000 20-39-310-0000 20-39-310-0000 20-39-310-0000 20-39-310-0000 20-39-310-0000 20-39-310-0000 20-39-310-0000 20-39-310-0000 20-39-310-0000 20-39-310-0000 20-39-310-0000 20-39-310-0000 20-39-310-0000 20-39-310-0000 20-39-310-0000 20-39-310-0000 20-39-310-0000 20-39-310-0000 20-39-310-0000 20-39-310-0000 20-39-310-0000 20-39-310-0000 20-39-310-0000 | 2015 W 69TH ST 6723 S THROOP ST 7725 S NORMAL AVE 412 W WINNECONNA PKWY 7821 S HALSTED ST 1319 W 79TH ST 7925 S EMERALD AVE 7641 S NORMAL AVE 8039 S PARNELL AVE 1272 W 74TH ST 6827 S ELIZABETH ST 6827 S ELIZABETH ST 1641 W 69TH ST 1719 S FIELDING AVE 7713 S ARCINE AVE 7719 S FIELDING AVE 7713 S RACINE AVE 7710 S PEORIA ST 7809 S HALSTED ST 7825 S HALSTED ST 7825 S HALSTED ST 7835 S HALSTED ST 7837 S PARSELL AVE 1721 S PERCENT ST 1721 S FIELDING AVE 7713 S FIELDING AVE 7713 S FIELDING AVE 7713 S FIELDING AVE 7713 S PEORIA ST 7809 S HALSTED ST 7825 S HALSTED ST 7835 S HALSTED ST 7835 S HALSTED ST 7845 S HALSTED ST 7879 S FIELDING AVE 7713 S PERCENT ST 1691 S EGGLESTON AVE 7701 S FIELDING AVE 1721 S PERCENT ST 6802 S HERMITAGE AVE 1716 W 69TH ST 1653 W 69TH ST 1653 W 69TH ST 1653 W 69TH ST 1714 S RACINE AVE 1045 W 79TH ST | Owned by City | RS-3 RT-4 B1-3 B1-2 RS-3 RT-4 B3-1 RS-3 RS-2 RS-3 RS-3 RS-3 RS-3 B1-2 B1-2 B1-1 RS-3 B1-3 B1-3 B1-3 B1-3 B1-3 B1-3 RT-4 RT-4 RT-4 RT-4 RS-3 RS-3 RS-3 RS-3 RS-3 RS-3 RS-3 RS-3 | 17 WEST ENGLEWOOD 17 GREATER GRAND CROSSING 17 GREATER GRAND CROSSING 17 GREATER GRAND CROSSING 17 AUBURN GRESHAM 17 AUBURN GRESHAM 17 AUBURN GRESHAM 17 GREATER GRAND CROSSING 17 WEST ENGLEWOOD 17 AUBURN GRESHAM 17 WEST ENGLEWOOD 17 AUBURN GRESHAM 18 WEST ENGLEWOOD 17 AUBURN GRESHAM | Verified Unverified | 10/11/2017 |

| 20-33-112-040-0000 | 508 W 81ST ST | Owned by City - | RS-3 | 17 CHATHAM | Verified | 11/10/2005 - |
|------------------------------------------|---------------------------------------------|------------------------------------|--------------|------------------------------------------------|----------------------------------|--------------|
| 20-28-332-019-0000 | 7820 S STEWART AVE | Owned by City - | RT-4 | 17 GREATER GRAND CROSSING | Verified | 10/23/2013 - |
| 20-33-102-046-0000 | 651 W 79TH ST | Owned by City - | B1-2 | 17 AUBURN GRESHAM | Verified | 4/23/2002 - |
| 20-28-318-008-0000 20-29-132-058-0000 | 7715 S FIELDING AVE 7416 S RACINE AVE | Owned by City - Owned by City - | RT-4 B1-1 | 17 GREATER GRAND CROSSING 17 WEST ENGLEWOOD | Unverified Unverified | - |
| 20-29-421-022-0000 | 7730 S PEORIA ST | Owned by City - | RS-3 | 17 AUBURN GRESHAM | Unverified | |
| 20-28-318-019-0000 | 7743 S FIELDING AVE | Owned by City - | RT-4 | 17 GREATER GRAND CROSSING | Unverified | _ |
| 20-28-318-027-0000 | 7720 S NORMAL AVE | Owned by City - | RT-4 | 17 GREATER GRAND CROSSING | Unverified | |
| 20-28-318-029-0000 | 7724 S NORMAL AVE | Owned by City - | RT-4 | 17 GREATER GRAND CROSSING | Unverified | |
| 20-28-319-016-0000 | 7759 S NORMAL AVE | Owned by City - | RT-4 | 17 GREATER GRAND CROSSING | Unverified | |
| 20-28-320-014-0000 | 418 W WINNECONNA PKWY | Owned by City - | RT-4 | 17 GREATER GRAND CROSSING | Unverified | |
| 20-28-321-005-0000 | 7811 S HALSTED ST | Owned by City - | B1-3 | 17 AUBURN GRESHAM | Verified | 2/11/1987 - |
| 20-28-321-006-0000 20-32-104-007-0000 | 7813 S HALSTED ST | Owned by City - | B1-3 | 17 AUBURN GRESHAM | Unverified Verified | |
| 20-32-104-007-0000 | 1341 W 79TH ST 1335 W 79TH ST | Owned by City - Owned by City - | B1-2 B1-2 | 17 AUBURN GRESHAM 17 AUBURN GRESHAM | Unverified | 5/18/1999 - |
| 20-32-106-002-0000 | 1253 W 79TH ST | Owned by City - | B1-1 | 17 AUBURN GRESHAM | Unverified | |
| 20-32-106-004-0000 | 1245 W 79TH ST | Owned by City - | B1-1 | 17 AUBURN GRESHAM | Unverified | _ |
| 20-28-321-014-0000 | 7847 S HALSTED ST | Owned by City - | B1-3 | 17 AUBURN GRESHAM | Unverified | |
| 20-29-216-005-0000 | 7315 S RACINE AVE | Owned by City - | B1-1 | 17 ENGLEWOOD | Unverified | |
| 20-33-101-025-0000 | 7914 S UNION AVE | Owned by City - | RS-3 | 17 AUBURN GRESHAM | Unverified | = - |
| 20-28-318-006-0000 | 7711 S FIELDING AVE | Owned by City - | RT-4 | 17 GREATER GRAND CROSSING | Unverified | |
| 20-29-129-030-0000 | 1274 W 74TH ST | Owned by City - | RS-2 | 17 WEST ENGLEWOOD | Unverified | |
| 20-19-424-033-0000 | 7020 S WINCHESTER AVE | Owned by City - | RS-3 | 17 WEST ENGLEWOOD | Verified | 2/24/2017 - |
| 20-20-315-027-0000 | 6818 S RACINE AVE | Owned by City - | B1-1 | 17 WEST ENGLEWOOD | Unverified | |
| 20-20-315-002-0000 20-29-219-031-0000 | 6807 S ELIZABETH ST 7348 S MORGAN ST | Owned by City - Owned by City - | RS-3 RS-3 | 17 WEST ENGLEWOOD 17 ENGLEWOOD | Unverified Unverified | - |
| 20-29-219-034-0000 | 7356 S MORGAN ST | Owned by City - | RS-3 | 17 ENGLEWOOD 17 ENGLEWOOD | | |
| 20-29-306-016-0000 | 7645 S BISHOP ST | Owned by City - | RS-3 | 17 AUBURN GRESHAM | Verified | 10/5/2017 - |
| 20-29-430-029-0000 | 846 W 79TH ST | Owned by City - | B1-2 | 17 AUBURN GRESHAM | Unverified | |
| 20-20-314-028-0000 | 6820 S ELIZABETH ST | Owned by City - | RS-3 | 17 WEST ENGLEWOOD | Unverified | _ |
| 20-19-411-043-0000 | 1806 W 69TH ST | Owned by City - | RS-3 | 17 WEST ENGLEWOOD | Unverified | |
| 20-28-318-015-0000 | 7735 S FIELDING AVE | Owned by City - | RT-4 | 17 GREATER GRAND CROSSING | Unverified | |
| 20-28-318-016-0000 | 7737 S FIELDING AVE | Owned by City - | RT-4 | 17 GREATER GRAND CROSSING | Unverified | |
| 20-28-318-017-0000 | 7739 S FIELDING AVE | Owned by City - | RT-4 | 17 GREATER GRAND CROSSING | Unverified | |
| 20-29-422-032-0000 | 7752 S GREEN ST | Owned by City - | RS-3 | 17 AUBURN GRESHAM | Unverified | |
| 20-28-319-008-0000 | 7735 S NORMAL AVE | Owned by City - | RT-4 | 17 GREATER GRAND CROSSING | Unverified | |
| 20-28-320-015-0000 | 426 W WINNECONNA PKWY | Owned by City - | RT-4 | 17 GREATER GRAND CROSSING | Unverified | |
| 20-32-105-002-0000 | 1317 W 79TH ST | Owned by City - | B1-2 | 17 AUBURN GRESHAM | Unverified | - |
| 20-29-216-004-0000 | 7309 S RACINE AVE | Owned by City - | RS-3 | 17 ENGLEWOOD | Unverified | - |
| 20-29-216-006-0000 | 7317 S RACINE AVE | Owned by City - | B1-1 RS-2 | 17 ENGLEWOOD 17 WEST ENGLEWOOD | Unverified Unverified | - |
| 20-30-207-008-0000 20-33-112-014-0000 | 7123 S MARSHFIELD AVE 8025 S PARNELL AVE | Owned by City - Owned by City - | RS-2 RS-3 | 17 CHATHAM | Unverified | |
| 20-33-112-014-0000 | 514 W 81ST ST | Owned by City - | RS-3 | 17 CHATHAM | Unverified | |
| 20-28-318-002-0000 | 7703 S FIELDING AVE | Owned by City - | RT-4 | 17 GREATER GRAND CROSSING | Unverified | _ |
| 20-28-318-005-0000 | 7709 S FIELDING AVE | Owned by City - | RT-4 | 17 GREATER GRAND CROSSING | Unverified | |
| 20-29-401-003-0000 | 7507 S MAY ST | Owned by City - | RS-3 | 17 AUBURN GRESHAM | Unverified | - |
| 20-19-408-031-0000 | 6834 S WINCHESTER AVE | Owned by City - | RS-3 | 17 WEST ENGLEWOOD | Unverified | = - |
| 20-19-410-008-0000 | 6819 S WOLCOTT AVE | Owned by City - | RS-3 | 17 WEST ENGLEWOOD | Unverified | |
| 20-20-314-014-0000 | 6837 S THROOP ST | Owned by City - | RS-3 | 17 WEST ENGLEWOOD | Unverified | |
| 20-19-425-013-0000 | 7031 S WINCHESTER AVE | Owned by City - | RS-3 | 17 WEST ENGLEWOOD | Unverified | |
| 20-29-316-021-0000 | 7718 S RACINE AVE | Owned by City - | B1-1 | 17 AUBURN GRESHAM | Unverified | |
| 20-29-318-035-0000 | 1462 W 79TH ST | Owned by City - | B1-2 | 17 AUBURN GRESHAM | Unverified | - |
| 20-20-310-029-0000 | 6826 S BISHOP ST | Owned by City - | RS-3 | 17 WEST ENGLEWOOD | Unverified | - |
| 20-19-426-025-0000 20-19-418-005-0000 | 7000 S HONORE ST 1849 W 69TH ST | Owned by City - Owned by City - | RS-3 RS-3 | 17 WEST ENGLEWOOD 17 WEST ENGLEWOOD | Unverified Unverified | |
| 20-19-421-008-0000 | 1707 W 69TH ST | Owned by City - | RS-3 | 17 WEST ENGLEWOOD | Unverified | |
| 20-28-318-012-0000 | 7733 S FIELDING AVE | Owned by City - | RT-4 | 17 GREATER GRAND CROSSING | Partially Verified | _ |
| 20-19-430-046-0000 | 1644 W 71ST ST | Owned by City - | RS-3 | 17 WEST ENGLEWOOD | Unverified | |
| 20-20-327-012-0000 | 7031 S BISHOP ST | Owned by City - | RS-3 | 17 WEST ENGLEWOOD | Unverified | |
| 20-28-318-007-0000 | 7713 S FIELDING AVE | Owned by City - | RT-4 | 17 GREATER GRAND CROSSING | Partially Verified | |
| 20-19-411-040-0000 | 1816 W 69TH ST | Owned by City - | RS-3 | 17 WEST ENGLEWOOD | Unverified | |
| 20-19-410-041-0000 | 1846 W 69TH ST | Owned by City - | RS-3 | 17 WEST ENGLEWOOD | Unverified | |
| 20-20-305-016-0000 | 6731 S ADA ST | Owned by City - | RS-3 | 17 WEST ENGLEWOOD | Partially Verified | - |
| 20-30-203-029-0000 | 6930 S WOLCOTT AVE 7159 S HONORE ST | Owned by City - Owned by City - | RS-3 RS-2 | 17 WEST ENGLEWOOD 17 WEST ENGLEWOOD | Unverified Unverified | - |
| 20-19-412-042-0000 | 1742 W 69TH ST | Owned by City - | RS-3 | 17 WEST ENGLEWOOD | Partially Verified | |
| 20-19-417-008-0000 | 6923 S WINCHESTER AVE | Owned by City - | RS-3 | 17 WEST ENGLEWOOD | Unverified | _ |
| 20-19-408-041-0000 | 1936 W 69TH ST | Owned by City - | RS-3 | 17 WEST ENGLEWOOD | Unverified | |
| 20-19-422-019-0000 | 6937 S PAULINA ST | Owned by City - | RS-3 | 17 WEST ENGLEWOOD | Partially Verified | |
| 20-20-304-029-0000 | 6718 S ADA ST | Owned by City - | RS-3 | 17 WEST ENGLEWOOD | Partially Verified | |
| 20-19-422-037-0000 | 6934 S MARSHFIELD AVE | Owned by City - | RS-3 | 17 WEST ENGLEWOOD | Partially Verified | |
| 20-30-215-019-0000 | 7245 S MARSHFIELD AVE | Owned by City - | RS-2 | 17 WEST ENGLEWOOD | Unverified | - |
| 20-19-421-039-0000 | 6942 S PAULINA ST | Owned by City - | RS-3 | 17 WEST ENGLEWOOD | Unverified | |
| 20-19-419-033-0000 | 6922 S WOOD ST 7530 S HALSTED ST | Owned by City - Owned by City - | RS-3 B1-2 | 17 WEST ENGLEWOOD 17 AUBURN GRESHAM | Unverified Unverified | - |
| 20-29-407-026-0000 20-30-205-037-0000 | 7530 S HALSTED ST 7132 S PAULINA ST | Owned by City - Owned by City - | RS-2 | 17 AUBURN GRESHAM 17 WEST ENGLEWOOD | Unverified | - |
| 20-29-218-026-0000 | 7302 S CARPENTER ST | Owned by City - | RS-2 RS-3 | 17 ENGLEWOOD | Unverified | |
| 20-20-324-004-0000 | 7009 S ASHLAND AVE | Owned by City - | RS-2 | 17 WEST ENGLEWOOD | Partially Verified | |
| 20-28-414-024-0000 | 7740 S VINCENNES AVE | Owned by City - | C1-2 | 17 GREATER GRAND CROSSING | Unverified | |
| 20-28-318-042-0000 | 7706 S NORMAL AVE | Owned by City - | RT-4 | 17 GREATER GRAND CROSSING | Partially Verified | |
| 19-24-424-001-0000 | 7001 S TALMAN AVE | Owned by City - | RS-3 | 17 CHICAGO LAWN | Unverified | |
| 20-19-417-007-0000 | 6921 S WINCHESTER AVE | Owned by City - | RS-3 | 17 WEST ENGLEWOOD | Unverified | |
| 20-20-208-006-0000 | 6414 S RACINE AVE | Owned by City - | POS-1 | 17 WEST ENGLEWOOD | Partially Verified | |
| 20-20-305-030-0000 | 6726 S THROOP ST | Owned by City - | RS-3 | 17 WEST ENGLEWOOD | Unverified | |
| 20-33-112-033-0000 | 502 W 81ST ST | Owned by City - | RS-3 | 17 CHATHAM | Partially Verified | - |
| 20-19-430-032-0000 20-29-216-013-0000 | 7028 S MARSHFIELD AVE 7333 S RACINE AVE | Owned by City - Owned by City - | RS-3 B1-1 | 17 WEST ENGLEWOOD 17 ENGLEWOOD | Unverified Unverified | |
| 20-29-216-013-0000 | 7114 S MARSHFIELD AVE | Owned by City - | RS-2 | 17 WEST ENGLEWOOD | Unverified | |
| 20-29-132-059-0000 | 7418 S RACINE AVE | Owned by City - | B1-1 | 17 WEST ENGLEWOOD | Unverified | |
| 20-32-201-001-0000 | 1123 W 79TH ST | Owned by City - | B1-2 | 17 AUBURN GRESHAM | Unverified | |
| 20-19-418-004-0000 | 1851 W 69TH ST | Owned by City - | RS-3 | 17 WEST ENGLEWOOD | Unverified | - |
| 20-19-336-037-0000 | 2024 W 70TH PL | Owned by City - | RS-2 | 17 WEST ENGLEWOOD | Unverified | - |
| 20-29-415-023-0000 | 7620 S HALSTED ST | Owned by City - | B1-2 | 17 AUBURN GRESHAM | Unverified | - |
| 20-19-412-043-0000 | 1740 W 69TH ST | Owned by City - | RS-3 | 17 WEST ENGLEWOOD | Unverified | - |
| 20-33-104-018-0000 | 7926 S PARNELL AVE | Owned by City - | RS-3 | 17 CHATHAM | Partially Verified | - |
| 20-29-126-024-0000 | 1450 W 74TH ST | Owned by City - | RS-2 | 17 WEST ENGLEWOOD | Unverified | - |
| 20-20-313-020-0000 | 6802 S THROOP ST | Owned by City - | RS-3 | 17 WEST ENGLEWOOD | Partially Verified | - |
| 20-20-315-030-0000 20-19-408-038-0000 | 6826 S RACINE AVE 1942 W 69TH ST | Owned by City - Owned by City - | B1-1 RS-3 | 17 WEST ENGLEWOOD 17 WEST ENGLEWOOD | Partially Verified Unverified | - |
| 20-19-408-038-0000 | 7800 S MAY ST | Owned by City - | RS-3 | 17 AUBURN GRESHAM | Partially Verified | |
| 20-19-422-006-0000 | 1645 W 69TH ST | Owned by City - | RS-3 | 17 WEST ENGLEWOOD | Unverified | - |
| | | | | | | |
| | | | | | | |

| 20-28-414-023-0000 20-19-301-041-0000 | | | | | | | |
|-----------------------------------------------------------------------------------------------------------------------------------------------------------------------------------------------------------------------------------------------------------------------------------------------------------------------------------------------------------------------------------------------------------------------------------------------------------------------------------------------------------------------------------------------------------------------------------------------------------------------------------------------------------------------------------------------------------------------------------------------------------------------------------------------------------------------------------------------------------------------------------------------------------------------------------------------------------------------------------------------------------------------------------------------------------------------------------------------------------------------------------------------------------------------------------------------------------------------------------------------------------------------------------------------------------------------------------------------------------------------------------------------------------------------------------------------------------------------------------------------------------------------------------------------------------------------------------------------------------------------------------------------------------------------------------------------------------------------------------------------------------------------------------------------------------------------------------------------------------------------------------------------------------------------------------------------------------------------------------------------------------------------------|--------------------------------------------------------------------------------------------------------------------------------------------------------------------------------------------------------------------------------------------------------------------------------------------------------------------------------------------------------------------------------------------------------------------------------------------------------------------------------------------------------------------------------------------------------------------------------------------------------------------------------------------------------------------------------------------------------------------------------------------------------------------------------------------------------------------------------------------------------------------------------------------------------------------------------------------------------------------------------------------------------------------------------------------------------------------------------------------------------------------------------------------------------------------------------------------------------------------------------------------------------------------------------------------------------------------------------------------------------------------------------------------------------------------------------------------------------------------------------------------------------------------------------------------------------------------------------------------------------------------------------------------------------------------------------------------------------------------------------------------------------------------------------------------------------------------------------------------------------------------------------------------------------------------------------------------------------------------------------------------------------------------------------------------------------------------------------------------------------------------------------|--------------------------------------------------------------------------------------------------------------------------------------------------------------------------------------------------------------------------------------------------------------------------------------------------------------------------------------------------------------------------------------------------------------------------------------------------------------------------------------------------------------------------------------------------------------------------------------------------------------------------------------------------------------------------------------------------------------------------------------------------------------------------------------------------------------------------------------------------------------------------------------------------------------------------------------------------------------------------------------------------------------------------------------------------------------------------------------------------------------------------------------------------------------------------------------------------------------------------------------------------------------------------------------------------------------------------------------------------------------------------------------------------------------------------------------------------------------------------------------------------------------------------------------------------------------------------------------------------------------------------------------------------------------------------------------------------------------------------------------------------------------------------------------------------------------------------------------------------------------------------------------------------------------------------------------------------------------------------------------------------------------------------------------------------------------------------------------------------------------------------------|--------------------------------------------------------------------------------------------------------------------------------------------------------------|----------------------------------------------------------------------------------------------------------------------------------------------------------------------------------------------------------------------------------------------------------------------------------------------------------------------------------------------------------------------------------------------------------------------------------------------------------------------------------------------------------------------------------------------------------------------------------------------------------------------------------------------------------------------------------------------------------------------------------------------------------------------------------------------------------------------------------------------------------------------------------------------------------------------------------------------------------------------------------------------------------------------------------------------------------------------------------------------------------------------------------------------------------------------------------------------------------------------------------------------------------------------------------------------------------------------------------------------------------------------------------------------------------------------------------------------------------------------------------------------------------------------------------------------------------------------------|----------------------------------------------------------------------------------------------------------------------------------------------------------------------------------------------------------------------------------------------------------------------------------------------------------------------------------------------------------------------------------------------------------------------------------------------------------------------------------------------------------------------------------------------------------------------------------------------------------------------------------------------------------------------------------------------------------------------------------------------------------------------------------------------------------------------------------------------------------------------------------------------------------------------------------------------------------------------------------------------------------------------------------------------------------------------------------------------------------------------------------------------------------------------------------------------------------------------------------------------------------------------------------------------------------------------------------------------------------------------------------------------------------------------------------------------------------------------------------------------------------------------------------------------------------------------------------------------------------------------------------------------------------------------------------------------------------------------------------------------------------------------------------------------------------------------------------------------------------------------------------------------------------------------------------------------------------------------------------------------------------------------------------------------------------------------------------------------------------------------------------------------------------------------------------------------------------------------------------------------------------------------------------------------------------------------------------------------------------------------------------------------------------------------------------------------------------------------------------|-----------------------------------------|---|
| 20-19-301-041-0000 | 7738 S VINCENNES AVE | Owned by City - | C1-2 | 17 GREATER GRAND CROSSING | Unverified | - | |
| | 6754 S OAKLEY AVE | Owned by City - | RS-2 | 17 CHICAGO LAWN | Unverified | - | |
| 20-19-411-037-0000 | 1824 W 69TH ST | Owned by City - | RS-3 | 17 WEST ENGLEWOOD | Unverified | - | |
| 20-29-216-008-0000 20-20-315-024-0000 | 7321 S RACINE AVE 6810 S RACINE AVE | Owned by City - Owned by City - | B1-1 RS-3 | 17 ENGLEWOOD 17 WEST ENGLEWOOD | Unverified Unverified | - | |
| 20-30-432-037-0000 | 1736 W 79TH ST | Owned by City - | B1-1 | 17 AUBURN GRESHAM | Partially Verified | - | |
| 20-30-215-018-0000 | 7243 S MARSHFIELD AVE | Owned by City - | RS-2 | 17 WEST ENGLEWOOD | Unverified | - | |
| 20-32-104-008-0000 | 1339 W 79TH ST | Owned by City - | B1-2 | 17 AUBURN GRESHAM | Unverified | - | |
| 20-29-216-011-0000 | 7329 S RACINE AVE | Owned by City - | B1-1 | 17 ENGLEWOOD | Unverified | - | - |
| 20-19-422-010-0000 | 6915 S PAULINA ST | Owned by City - | RS-3 | 17 WEST ENGLEWOOD | Partially Verified | - | |
| 20-33-112-047-0000 20-20-306-037-0000 | 511 W 80TH ST 6744 S ELIZABETH ST | Owned by City - Owned by City - | RS-3 RS-3 | 17 CHATHAM 17 WEST ENGLEWOOD | Unverified Unverified | - | |
| 20-19-422-041-0000 | 6942 S MARSHFIELD AVE | Owned by City - | RS-3 | 17 WEST ENGLEWOOD | Unverified | = . | |
| 20-32-106-003-0000 | 1247 W 79TH ST | Owned by City - | B1-1 | 17 AUBURN GRESHAM | Unverified | - | |
| 20-33-112-039-0000 | 506 W 81ST ST | Owned by City - | RS-3 | 17 CHATHAM | Partially Verified | - | |
| 20-19-422-005-0000 | 1647 W 69TH ST | Owned by City - | RS-3 | 17 WEST ENGLEWOOD | Unverified | - | - |
| 20-19-416-014-0000 | 6957 S DAMEN AVE | Owned by City - | RS-3 | 17 WEST ENGLEWOOD | Unverified | - | |
| 20-33-112-041-0000 20-29-132-050-0000 | 510 W 81ST ST 1220 W 74TH PL | Owned by City - Owned by City - | RS-3 RS-2 | 17 CHATHAM 17 WEST ENGLEWOOD | Partially Verified Unverified | _ | |
| 20-28-318-028-0000 | 7722 S NORMAL AVE | Owned by City - | RT-4 | 17 GREATER GRAND CROSSING | Partially Verified | = . | |
| 20-33-105-009-0000 | 7921 S PARNELL AVE | Owned by City - | RS-3 | 17 CHATHAM | Unverified | - | |
| 20-20-310-018-0000 | 6843 S LAFLIN ST | Owned by City - | RS-3 | 17 WEST ENGLEWOOD | Partially Verified | - | |
| 20-33-115-008-0000 | 8023 S VINCENNES AVE | Owned by City - | RS-3 | 17 CHATHAM | Partially Verified | - | |
| 20-19-326-004-0000 20-19-430-039-0000 | 2116 W 69TH PL 1648 W 71ST ST | Owned by City - Owned by City - | RS-2 RS-3 | 17 WEST ENGLEWOOD 17 WEST ENGLEWOOD | Unverified Unverified | _ | |
| 20-20-306-012-0000 | 6726 S THROOP ST | Owned by City - | RS-3 | 17 WEST ENGLEWOOD | Partially Verified | - · · · · · · · · · · · · · · · · · · · | |
| 20-29-220-006-0000 | 7315 S MORGAN ST | Owned by City - | RS-3 | 17 ENGLEWOOD | Unverified | - | |
| 20-19-418-007-0000 | 1843 W 69TH ST | Owned by City - | RS-3 | 17 WEST ENGLEWOOD | Unverified | = | |
| 20-33-111-004-0000 | 537 W 80TH ST | Owned by City - | RS-3 | 17 CHATHAM | Unverified | - | |
| 20-29-220-007-0000 | 7319 S MORGAN ST | Owned by City - | RS-3 | 17 ENGLEWOOD | Unverified | - | |
| 20-33-112-010-0000 20-20-326-041-0000 | 8017 S PARNELL AVE 1440 W 71ST ST | Owned by City - Owned by City - | RS-3 RS-3 | 17 CHATHAM 17 WEST ENGLEWOOD | Unverified Partially Verified | - | |
| 20-30-209-015-0000 | 7237 S WINCHESTER AVE | Owned by City - | RS-2 | 17 WEST ENGLEWOOD 17 WEST ENGLEWOOD | Unverified | | |
| 20-20-312-024-0000 | 6812 S ADA ST | Owned by City - | RS-3 | 17 WEST ENGLEWOOD | Unverified | - | _ |
| 20-19-426-029-0000 | 7010 S HONORE ST | Owned by City - | RS-3 | 17 WEST ENGLEWOOD | Partially Verified | = | |
| 20-30-214-024-0000 | 7200 S MARSHFIELD AVE | Owned by City - | RS-2 | 17 WEST ENGLEWOOD | Unverified | - | |
| 20-20-307-009-0000 | 6745 S ELIZABETH ST | Owned by City - | RS-3 | 17 WEST ENGLEWOOD | Partially Verified | - | |
| 20-20-326-010-0000 | 7029 S LAFLIN ST 7402 S PEORIA ST | Owned by City - | RS-3 RS-3 | 17 WEST ENGLEWOOD 17 ENGLEWOOD | Partially Verified | - | |
| 20-29-228-019-0000 20-33-112-001-0000 | 525 W 80TH ST | Owned by City - Owned by City - | RS-3 | 17 CHATHAM | Partially Verified Unverified | | |
| 20-33-115-009-0000 | 8029 S VINCENNES AVE | Owned by City - | RS-3 | 17 CHATHAM | Unverified | - | _ |
| 20-28-414-025-0000 | 7744 S VINCENNES AVE | Owned by City - | C1-2 | 17 GREATER GRAND CROSSING | Unverified | - | |
| 20-19-415-029-0000 | 6816 S ASHLAND AVE | Owned by City - | B3-2 | 17 WEST ENGLEWOOD | Unverified | - | |
| 20-29-133-002-0000 | 1279 W 74TH PL | Owned by City - | RS-2 | 17 WEST ENGLEWOOD | Partially Verified | - | |
| 20-28-319-004-0000 | 7719 S NORMAL AVE | Owned by City - | RT-4 RS-3 | 17 GREATER GRAND CROSSING 17 CHATHAM | Unverified Unverified | - | |
| 20-33-112-029-0000 20-29-216-009-0000 | 8034 S NORMAL AVE 7325 S RACINE AVE | Owned by City - Owned by City - | R3-3 B1-1 | 17 ENGLEWOOD | Unverified | | |
| 20-19-312-006-0000 | 6815 S OAKLEY AVE | Owned by City - | RS-2 | 17 CHICAGO LAWN | Unverified | - | _ |
| 20-19-421-005-0000 | 1713 W 69TH ST | Owned by City - | RS-3 | 17 WEST ENGLEWOOD | Unverified | = | |
| 20-33-112-013-0000 | 8023 S PARNELL AVE | Owned by City - | RS-3 | 17 CHATHAM | Partially Verified | - | |
| 20-28-318-004-0000 | 7707 S FIELDING AVE | Owned by City - | RT-4 | 17 GREATER GRAND CROSSING | Partially Verified | - | - |
| 20-30-214-014-0000 20-19-422-004-0000 | 7237 S PAULINA ST 1651 W 69TH ST | Owned by City - Owned by City - | RS-2 RS-3 | 17 WEST ENGLEWOOD 17 WEST ENGLEWOOD | Unverified Unverified | - | |
| | 1031 W 0311131 | Owned by City - | | | | - | |
| | 6944 S BELL AVE | Owned by City - | RS-2 | 17 CHICAGO LAWN | Unverified | - | |
| 20-19-323-039-0000 20-19-426-019-0000 | 6944 S BELL AVE 7043 S WOLCOTT AVE | Owned by City - Owned by City - | RS-2 RS-3 | 17 CHICAGO LAWN 17 WEST ENGLEWOOD | Unverified Partially Verified | - | |
| 20-19-323-039-0000 | | | | | | - - | |
| 20-19-323-039-0000 20-19-426-019-0000 20-30-121-048-0000 20-19-422-039-0000 | 7043 S WOLCOTT AVE 7358 S SEELEY AVE 6938 S MARSHFIELD AVE | Owned by City - Owned by City - Owned by City - | RS-3 RS-2 RS-3 | 17 WEST ENGLEWOOD 17 WEST ENGLEWOOD 17 WEST ENGLEWOOD | Partially Verified Partially Verified Unverified | - | |
| 20-19-323-039-0000 20-19-426-019-0000 20-30-121-048-0000 20-19-422-039-0000 20-20-314-010-0000 | 7043 S WOLCOTT AVE 7358 S SEELEY AVE 6938 S MARSHFIELD AVE 6827 S THROOP ST | Owned by City - Owned by City - Owned by City - Owned by City - | RS-3 RS-2 RS-3 RS-3 | 17 WEST ENGLEWOOD 17 WEST ENGLEWOOD 17 WEST ENGLEWOOD 17 WEST ENGLEWOOD | Partially Verified Partially Verified Unverified Unverified | - | |
| 20-19-323-039-0000 20-19-426-019-0000 20-30-121-048-0000 20-19-422-039-0000 20-20-314-010-0000 20-33-112-002-0000 | 7043 S WOLCOTT AVE 7358 S SEELEY AVE 6938 S MARSHFIELD AVE 6827 S THROOP ST 523 W 80TH ST | Owned by City - | RS-3 RS-2 RS-3 RS-3 RS-3 | 17 WEST ENGLEWOOD 17 WEST ENGLEWOOD 17 WEST ENGLEWOOD 17 WEST ENGLEWOOD 17 CHATHAM | Partially Verified Partially Verified Unverified Unverified Unverified | | |
| 20-19-323-039-0000 20-19-426-019-0000 20-30-121-048-0000 20-19-422-039-0000 20-20-314-010-0000 20-33-112-002-0000 20-28-311-005-0000 | 7043 S WOLCOTT AVE 7358 S SELEY AVE 6938 S MARSHFIELD AVE 6827 S THROOP ST 523 W 80TH ST 7600 S NORMAL AVE | Owned by City - | RS-3 RS-2 RS-3 RS-3 RS-3 RT-4 | 17 WEST ENGLEWOOD 17 WEST ENGLEWOOD 17 WEST ENGLEWOOD 17 WEST ENGLEWOOD 17 CHATHAM 17 GREATER GRAND CROSSING | Partially Verified Partially Verified Unverified Unverified Unverified Unverified Partially Verified | | |
| 20-19-323-039-0000 20-19-426-019-0000 20-30-121-048-0000 20-19-422-039-0000 20-20-314-010-0000 20-33-112-002-0000 | 7043 S WOLCOTT AVE 7358 S SEELEY AVE 6938 S MARSHFIELD AVE 6827 S THROOP ST 523 W 80TH ST | Owned by City - | RS-3 RS-2 RS-3 RS-3 RS-3 | 17 WEST ENGLEWOOD 17 WEST ENGLEWOOD 17 WEST ENGLEWOOD 17 WEST ENGLEWOOD 17 CHATHAM | Partially Verified Partially Verified Unverified Unverified Unverified | | |
| 20-19-323-039-0000 20-19-426-019-0000 20-30-121-048-0000 20-19-422-039-0000 20-20-314-010-0000 20-33-112-002-0000 20-28-311-005-0000 20-29-319-036-0000 | 7043 S WOLCOTT AVE 7358 S SEELEY AVE 6938 S MARSHIELD AVE 6827 S THROOP ST 523 W 80TH ST 7600 S NORMAL AVE 7302 S MORGAN ST | Owned by City - | RS-3 RS-2 RS-3 RS-3 RS-3 RT-4 RS-3 | 17 WEST ENGLEWOOD 17 WEST ENGLEWOOD 17 WEST ENGLEWOOD 17 WEST ENGLEWOOD 17 CHATHAM 17 GREATER GRAND CROSSING 17 ENGLEWOOD | Partially Verified Partially Verified Unverified Unverified Unverified Partially Verified Unverified | | |
| 20-19-323-039-0000 20-19-426-019-0000 20-30-121-048-0000 20-19-422-039-0000 20-20-314-010-0000 20-33-112-002-0000 20-28-311-005-0000 20-29-219-036-0000 20-20-307-028-0000 20-30-20-046-0000 20-30-200-046-0000 | 7043 S WOLCOTT AVE 7358 S SEELEY AVE 6938 S MARSHIELD AVE 6827 S THROOP ST 523 W 80TH ST 7600 S NORMAL AVE 7302 S MORGAN ST 6756 S RACINE AVE 7114 S PAULINA ST 7158 S WINCHESTER AVE | Owned by City | RS-3 RS-2 RS-3 RS-3 RS-3 RT-4 RS-3 RS-3 RS-2 RS-2 | 17 WEST ENGLEWOOD 17 WEST ENGLEWOOD 17 WEST ENGLEWOOD 17 WEST ENGLEWOOD 17 CHATHAM 17 GREATER GRAND CROSSING 17 ENGLEWOOD 17 WEST ENGLEWOOD 17 WEST ENGLEWOOD 17 WEST ENGLEWOOD 17 WEST ENGLEWOOD | Partially Verified Partially Verified Unverified Unverified Unverified Partially Verified Unverified Unverified Unverified Unverified Unverified Unverified | | |
| 20-19-323-039-0000 20-19-426-019-0000 20-39-121-048-0000 20-19-422-039-0000 20-20-314-010-0000 20-28-311-005-0000 20-28-311-005-0000 20-29-219-036-0000 20-20-307-028-0000 20-30-200-046-0000 20-19-420-004-0000 | 7043 S WOLCOTT AVE 7358 S SEELEY AVE 6938 S MARSHIELD AVE 6827 S THROOP ST 523 W 80TH ST 7600 S NORMAL AVE 7302 S MORGAN ST 6756 S RACINE AVE 7114 S PAULINA ST 1758 S WINCHESTER AVE 1751 W 69TH ST | Owned by City | RS-3 RS-2 RS-3 RS-3 RS-3 RT-4 RS-3 RS-3 RS-2 RS-2 | 17 WEST ENGLEWOOD 17 WEST ENGLEWOOD 17 WEST ENGLEWOOD 17 CHATHAM 17 GREATER GRAND CROSSING 17 ENGLEWOOD 17 WEST ENGLEWOOD | Partially Verified Partially Verified Unverified Unverified Unverified Partially Verified Unverified Unverified Unverified Unverified Unverified Unverified Unverified | | |
| 20-19-323-039-0000 20-19-426-019-0000 20-30-121-048-0000 20-19-422-039-0000 20-20-31-4-010-0000 20-33-112-002-0000 20-28-311-005-0000 20-29-219-036-0000 20-20-307-028-0000 20-30-205-047-0000 20-30-205-047-0000 20-30-205-047-0000 20-313-030-0000 | 7043 S WOLCOTT AVE 7358 S SEELEY AVE 6938 S MARSHFIELD AVE 6827 S THROOP ST 523 W 80TH ST 7600 S NORMAL AVE 7302 S MORGAN ST 6756 S RACINE AVE 7114 S PAULINA ST 7158 S WINCHESTER AVE 1751 W 69TH ST 6830 S THROOP ST | Owned by City - | RS-3 RS-2 RS-3 RS-3 RS-3 RT-4 RS-3 RS-3 RS-2 RS-2 RS-3 RS-3 | 17 WEST ENGLEWOOD 17 WEST ENGLEWOOD 17 WEST ENGLEWOOD 17 WEST ENGLEWOOD 17 CHATHAM 17 GREATER GRAND CROSSING 17 ENGLEWOOD 17 WEST ENGLEWOOD | Partially Verified Partially Verified Unverified Unverified Unverified Partially Verified Unverified Unverified Unverified Unverified Unverified Unverified Unverified Unverified Unverified | | |
| 20-19-323-039-0000 20-19-426-019-0000 20-30-121-048-0000 20-19-422-039-0000 20-20-314-010-0000 20-33-112-002-0000 20-28-311-005-0000 20-29-219-036-0000 20-20-307-028-0000 20-30-026-047-0000 20-30-205-047-0000 20-19-420-004-0000 20-19-420-004-0000 20-20-313-030-0000 20-28-300-012-0000 | 7043 S WOLCOTT AVE 7358 S SEELEY AVE 6938 S MARSHIELD AVE 6827 S THROOP ST 523 W 80TH ST 7600 S NORMAL AVE 7302 S MORGAN ST 6756 S RACINE AVE 7114 S PAULINA ST 7158 S WINCHESTER AVE 1751 W 69TH ST 6830 S THROOP ST 7545 S HALSTED ST | Owned by City | RS-3 RS-2 RS-3 RS-3 RS-3 RS-3 RS-3 RS-2 RS-2 RS-2 RS-3 RS-3 B1-2 | 17 WEST ENGLEWOOD 17 WEST ENGLEWOOD 17 WEST ENGLEWOOD 17 WEST ENGLEWOOD 17 CHATHAM 17 GREATER GRAND CROSSING 17 ENGLEWOOD 17 WEST ENGLEWOOD | Partially Verified Partially Verified Unverified | | |
| 20-19-323-039-0000 20-19-426-019-0000 20-30-121-048-0000 20-19-422-039-0000 20-20-31-4-010-0000 20-33-112-002-0000 20-28-311-005-0000 20-29-219-036-0000 20-20-307-028-0000 20-30-205-047-0000 20-30-205-047-0000 20-30-205-047-0000 20-313-030-0000 | 7043 S WOLCOTT AVE 7358 S SEELEY AVE 6938 S MARSHFIELD AVE 6827 S THROOP ST 523 W 80TH ST 7600 S NORMAL AVE 7302 S MORGAN ST 6756 S RACINE AVE 7114 S PAULINA ST 7158 S WINCHESTER AVE 1751 W 69TH ST 6830 S THROOP ST | Owned by City - | RS-3 RS-2 RS-3 RS-3 RS-3 RT-4 RS-3 RS-3 RS-2 RS-2 RS-3 RS-3 | 17 WEST ENGLEWOOD 17 WEST ENGLEWOOD 17 WEST ENGLEWOOD 17 WEST ENGLEWOOD 17 CHATHAM 17 GREATER GRAND CROSSING 17 ENGLEWOOD 17 WEST ENGLEWOOD | Partially Verified Partially Verified Unverified Unverified Unverified Partially Verified Unverified Unverified Unverified Unverified Unverified Unverified Unverified Unverified Unverified | | |
| 20-19-323-039-0000 20-19-426-019-0000 20-30-121-048-0000 20-19-422-039-0000 20-20-314-010-0000 20-33-112-002-0000 20-28-311-005-0000 20-29-219-036-0000 20-30-205-047-0000 20-30-205-047-0000 20-30-205-047-0000 20-30-305-0000 20-28-300-012-0000 20-19-420-0000 20-19-436-013-0000 20-19-336-013-0000 20-19-336-013-0000 20-28-414-007-0000 | 7043 S WOLCOTT AVE 7358 S SEELEY AVE 6938 S MARSHIFLED AVE 6827 S THROOP ST 523 W 80TH ST 7600 S NORMAL AVE 7302 S MORGAN ST 6756 S RACINE AVE 7114 S PAULINA ST 7158 S WINCHESTER AVE 1751 W 69TH ST 6830 S THROOP ST 7545 S HALSTED ST 7024 S MARSHIFLED AVE 2025 W 70TH ST 7735 S STEWART AVE | Owned by City | RS-3 RS-2 RS-3 RS-3 RS-3 RS-4 RS-3 RS-2 RS-2 RS-2 RS-3 RS-3 RS-3 RS-3 RS-3 RS-3 RS-3 RS-3 | 17 WEST ENGLEWOOD 17 WEST ENGLEWOOD 17 WEST ENGLEWOOD 17 WEST ENGLEWOOD 17 CHATHAM 17 GREATER GRAND CROSSING 17 ENGLEWOOD 17 WEST ENGLEWOOD 17 GREATER GRAND CROSSING | Partially Verified Partially Verified Unverified | | |
| 20-19-323-039-0000 20-19-426-019-0000 20-30-121-048-0000 20-19-422-039-0000 20-20-314-010-0000 20-32-31-12-002-0000 20-28-311-005-0000 20-29-219-036-0000 20-30-205-047-0000 20-30-205-047-0000 20-30-205-040-0000 20-19-420-004-0000 20-29-313-030-0000 20-28-300-012-0000 20-19-336-013-0000 20-19-336-013-0000 20-28-414-007-0000 20-28-414-007-0000 20-28-414-007-0000 | 7043 S WOLCOTT AVE 7358 S SEELEY AVE 6938 S MARSHIELD AVE 6827 S THROOP ST 523 W 80TH ST 7600 S NORMAL AVE 7302 S MORGAN ST 6756 S RACINE AVE 7114 S PAULINA ST 7158 S WINCHESTER AVE 1751 W 69TH ST 6830 S THROOP ST 7545 S HALSTED ST 7024 S MARSHFIELD AVE 2025 W 70TH ST 7735 S STEWART AVE 1253 W MARQUETTE RD | Owned by City | RS-3 RS-2 RS-3 RS-3 RS-3 RT-4 RS-3 RS-2 RS-2 RS-2 RS-3 B1-2 RS-3 RS-3 RS-3 RS-3 RS-3 | 17 WEST ENGLEWOOD 17 WEST ENGLEWOOD 17 WEST ENGLEWOOD 17 WEST ENGLEWOOD 17 CHATHAM 17 GREATER GRAND CROSSING 17 ENGLEWOOD 17 WEST ENGLEWOOD 17 ENSLEWOOD 17 ENSLEWOOD 17 WEST ENGLEWOOD 17 GREATER GRAND CROSSING 17 WEST ENGLEWOOD | Partially Verified Partially Verified Unverified Unverified Unverified Unverified Unverified Unverified Unverified Unverified Unverified Unverified Unverified Unverified Unverified Unverified Unverified Unverified Unverified Unverified Unverified Unverified Unverified Unverified Unverified Unverified Unverified Unverified Unverified Unverified Unverified Unverified Unverified Unverified Unverified Unverified Unverified Unverified Unverified Unverified Unverified Unverified Unverified Unverified Unverified Unverified Unverified Unverified Unverified Unverified Unverified Unverified Unverified Unverified Unverified Unverified Unverified Unverified Unverified Unverified Unverified Unverified Unverified Unverified Unverified Unverified Unverified Unverified Unverified Unverified Unverified Unverified Unverified Unverified Unverified Unverified Unverified Unverified Unverified Unverified Unverified Unverified Unverified Unverified Unverified Unverified Unverified Unverified Unverified Unverified Unverified Unverified Unverified Unverified Unverified Unverified Unverified Unverified Unverified Unverified Unverified Unverified Unverified Unverified Unverified Unverified Unverified Unverified Unverified Unverified Unverified Unverified Unverified Unverified Unverified Unverified Unverified Unverified Unverified Unverified Unverified Unverified Unverified Unverified Unverified Unverified Unverified Unverified Unverified Unverified Unverified Unverified Unverified Unverified Unverified Unverified Unverified Unverified Unverified Unverified Unverified Unverified Unverified Unverified Unverified Unverified Unverified Unverified Unverified Unverified Unverified Unverified Unverified Unverified Unverified Unverified Unverified Unverified Unverified Unverified Unverified Unverified Unverified Unverified Unverified Unverified Unverified Unverified Unverified Un | | |
| 20-19-323-039-0000 20-19-426-019-0000 20-30-121-048-0000 20-19-422-039-0000 20-20-314-010-0000 20-33-112-002-0000 20-28-311-005-0000 20-29-219-036-0000 20-20-307-028-0000 20-30-205-047-0000 20-30-205-047-0000 20-19-420-004-0000 20-19-430-0000 20-19-430-029-0000 20-19-430-029-0000 20-19-336-013-0000 20-28-414-007-0000 20-19-336-013-0000 20-20-306-002-0000 20-19-4310-042-0000 | 7043 S WOLCOTT AVE 7358 S SEELEY AVE 6338 S MARSHFIELD AVE 6827 S THROOP ST 523 W 80TH ST 7600 S NORMAL AVE 7302 S MORGAN ST 6756 S RACINE AVE 7114 S PAULINA ST 7158 S WINCHESTER AVE 1751 W 69TH ST 6830 S THROOP ST 7545 S HALSTED ST 7024 S MARSHFIELD AVE 2025 W 70TH ST 7735 S STEWART AVE 1253 W MARQUETTE RD 1842 W 69TH ST | Owned by City | RS-3 RS-2 RS-3 RS-3 RS-3 RS-3 RS-3 RS-2 RS-3 RS-3 RS-3 RS-2 RS-3 RS-2 RS-3 RS-2 RS-3 RS-3 | 17 WEST ENGLEWOOD 17 WEST ENGLEWOOD 17 WEST ENGLEWOOD 17 WEST ENGLEWOOD 17 CHATHAM 17 GREATER GRAND CROSSING 17 ENGLEWOOD 17 WEST ENGLEWOOD | Partially Verified Partially Verified Unverified | | |
| 20-19-323-039-0000 20-19-426-019-0000 20-30-121-048-0000 20-19-422-039-0000 20-20-314-010-0000 20-28-311-005-0000 20-28-311-005-0000 20-29-219-036-0000 20-39-205-047-0000 20-30-200-046-0000 20-19-420-004-0000 20-29-310-0000 20-19-430-029-0000 20-19-336-013-0000 20-28-300-012-0000 20-19-336-013-0000 20-28-300-0000 20-19-410-040-0000 20-28-300-0000 20-19-410-040-0000 20-19-410-040-0000 20-19-410-040-0000 20-19-410-040-0000 20-19-410-040-0000 | 7043 S WOLCOTT AVE 7358 S SEELEY AVE 6938 S MARSHIFLED AVE 6827 S THROOP ST 523 W 80TH ST 7600 S NORMAL AVE 7302 S MORGAN ST 6756 S RACINE AVE 7114 S PAULINA ST 7158 S WINCHESTER AVE 1751 W 69TH ST 6830 S THROOP ST 7545 S HALSTED ST 7024 S MARSHIFLED AVE 2025 W 70TH ST 7735 S STEWART AVE 1253 W MARQUETTE RD 1842 W 69TH ST 6920 S PAULINA ST | Owned by City | RS-3 RS-2 RS-3 RS-3 RS-3 RS-3 RS-2 RS-2 RS-3 RS-3 RS-3 RS-3 RS-2 RS-3 RS-3 RS-3 RS-3 RS-3 RS-3 | 17 WEST ENGLEWOOD 17 WEST ENGLEWOOD 17 WEST ENGLEWOOD 17 WEST ENGLEWOOD 17 CHATHAM 17 GREATER GRAND CROSSING 17 ENGLEWOOD 17 WEST ENGLEWOOD | Partially Verified Partially Verified Unverified | | |
| 20-19-323-039-0000 20-19-426-019-0000 20-30-121-048-0000 20-19-422-039-0000 20-20-314-010-0000 20-33-112-002-0000 20-28-311-005-0000 20-29-219-036-0000 20-20-307-028-0000 20-30-205-047-0000 20-30-205-047-0000 20-19-420-004-0000 20-19-430-0000 20-19-430-029-0000 20-19-430-029-0000 20-19-336-013-0000 20-28-414-007-0000 20-19-336-013-0000 20-20-306-002-0000 20-19-4310-042-0000 | 7043 S WOLCOTT AVE 7358 S SEELEY AVE 6338 S MARSHFIELD AVE 6827 S THROOP ST 523 W 80TH ST 7600 S NORMAL AVE 7302 S MORGAN ST 6756 S RACINE AVE 7114 S PAULINA ST 7158 S WINCHESTER AVE 1751 W 69TH ST 6830 S THROOP ST 7545 S HALSTED ST 7024 S MARSHFIELD AVE 2025 W 70TH ST 7735 S STEWART AVE 1253 W MARQUETTE RD 1842 W 69TH ST | Owned by City | RS-3 RS-2 RS-3 RS-3 RS-3 RS-3 RS-3 RS-2 RS-3 RS-3 RS-3 RS-2 RS-3 RS-2 RS-3 RS-2 RS-3 RS-3 | 17 WEST ENGLEWOOD 17 WEST ENGLEWOOD 17 WEST ENGLEWOOD 17 WEST ENGLEWOOD 17 CHATHAM 17 GREATER GRAND CROSSING 17 ENGLEWOOD 17 WEST ENGLEWOOD | Partially Verified Partially Verified Unverified | | |
| 20-19-323-039-0000 20-19-426-019-0000 20-30-121-048-0000 20-19-422-039-0000 20-20-314-010-0000 20-32-311-002-0000 20-28-311-002-0000 20-29-219-036-0000 20-30-200-046-0000 20-30-200-046-0000 20-19-420-004-0000 20-28-300-012-0000 20-19-430-029-0000 20-19-336-013-0000 20-28-310-0000 20-28-310-0000 20-19-4310-0000 20-28-310-0000 20-19-4310-0000 20-28-310-0000 20-31-0000 20-31-0000 20-31-0000 20-31-0000 20-31-0000 20-31-0000 20-31-0000 20-31-00000 20-31-100000 20-31-112-012-0000 | 7043 S WOLCOTT AVE 7358 S SEELEY AVE 6938 S MARSHFIELD AVE 6938 S MARSHFIELD AVE 6932 S T HROOP ST 7600 S NORMAL AVE 7302 S MORGAN ST 6756 S RACINE AVE 7114 S PAULINA ST 7158 S WINCHESTER AVE 1751 W 697H ST 6830 S THROOP ST 7545 S HALSTED ST 7024 S MARSHFIELD AVE 2025 W 70TH ST 7735 S STEWART AVE 1253 W MARQUETTE RD 1842 W 697H ST 6920 S PAULINA ST | Owned by City | RS-3 RS-2 RS-3 RS-3 RS-3 RS-3 RS-3 RS-2 RS-3 RS-3 RS-3 RS-3 RS-3 RS-3 RS-3 RS-3 | 17 WEST ENGLEWOOD 17 WEST ENGLEWOOD 17 WEST ENGLEWOOD 17 WEST ENGLEWOOD 17 CHATHAM 17 GREATER GRAND CROSSING 17 ENGLEWOOD 17 WEST ENGLEWOOD 17 CHATHAM | Partially Verified Partially Verified Unverified | | |
| 20-19-323-039-0000 20-19-426-019-0000 20-30-121-048-0000 20-19-422-039-0000 20-20-314-010-0000 20-32-311-002-0000 20-28-311-002-0000 20-32-31-005-0000 20-30-205-047-0000 20-30-205-047-0000 20-30-205-047-0000 20-31-3420-004-0000 20-19-431-0000 20-19-431-0000 20-19-431-0000 20-28-310-0000 20-19-431-0000 20-19-431-0000 20-19-431-0000 20-19-431-0000 20-19-431-0000 20-19-431-0000 20-33-3112-012-0000 20-39-415-022-0000 20-19-4410-0000 20-29-415-022-0000 20-19-4410-0000 20-29-415-022-0000 20-19-4410-0000 20-29-415-022-0000 20-19-4410-0000 | 7043 S WOLCOTT AVE 7358 S SEELEY AVE 6938 S MARSHFIELD AVE 6938 S MARSHFIELD AVE 6827 S THROOP ST 7600 S NORMAL AVE 7302 S MORGAN ST 6756 S RACINE AVE 7114 S PAULINA ST 7158 S WINCHESTER AVE 1751 W 697H ST 6830 S THROOP ST 7545 S HALSTED ST 7024 S MARSHFIELD AVE 2025 W 70TH ST 7735 S STEWART AVE 1253 W MARQUETTE RD 1842 W 697H ST 6920 S PAULINA ST 8047 S PARNELL AVE 1823 W 697H ST 7614 S HALSTED ST 7614 S HALSTED ST | Owned by City | RS-3 RS-2 RS-3 RS-3 RS-3 RS-3 RS-2 RS-2 RS-2 RS-3 RS-3 RS-3 RS-3 RS-3 RS-3 RS-3 RS-3 | 17 WEST ENGLEWOOD 17 WEST ENGLEWOOD 17 WEST ENGLEWOOD 17 WEST ENGLEWOOD 17 CHATHAM 17 GREATER GRAND CROSSING 17 ENGLEWOOD 17 WEST ENGLEWOOD 17 CHATHAM 17 WEST ENGLEWOOD 17 AUBURN GRESHAM 17 WEST ENGLEWOOD | Partially Verified Partially Verified Unverified | | |
| 20-19-323-039-0000 20-19-426-019-0000 20-30-121-048-0000 20-19-422-039-0000 20-20-314-010-0000 20-33-112-002-0000 20-28-311-005-0000 20-29-219-036-0000 20-20-307-028-0000 20-30-205-047-0000 20-30-205-047-0000 20-313-030-0000 20-28-300-012-0000 20-19-430-029-0000 20-19-430-0000 20-29-313-0000 20-29-313-0000 20-19-430-0000 20-19-431-0000 20-19-431-0000 20-19-431-0000 20-19-431-010000 20-19-411-010000 20-19-411-010000 20-19-411-010000 20-19-411-010000 20-19-411-010000 20-19-411-010000 20-19-411-010000 20-19-411-010000 20-19-411-002-0000 20-19-411-002-0000 20-19-411-002-0000 20-19-410-00000 20-19-410-00000 20-19-228-020-0000 | 7043 S WOLCOTT AVE 7358 S SEELEY AVE 6938 S MARSHFIELD AVE 6938 S MARSHFIELD AVE 6938 S MARSHFIELD AVE 6938 S MORTH ST 7600 S NORMAL AVE 7302 S MORGAN ST 6756 S RACINE AVE 7114 S PAULINA ST 7158 S WINCHESTER AVE 1751 W 69TH ST 6830 S THROOP ST 7545 S HALSTED ST 7024 S MARSHFIELD AVE 2025 W 70TH ST 7735 S STEWART AVE 1253 W MARQUETTE RD 1842 W 69TH ST 6920 S PAULINA ST 6920 S PAULINA ST 6920 S PAULINA ST 6921 S PAURINA ST 6924 S PAURINA ST 7614 S HALSTED ST 7614 S HALSTED ST 7614 S HALSTED ST 7143 W 69TH ST | Owned by City | RS-3 RS-2 RS-3 RS-3 RS-3 RS-3 RS-3 RS-2 RS-2 RS-3 B1-2 RS-3 RS-3 RS-3 RS-3 RS-3 RS-3 RS-3 RS-3 | 17 WEST ENGLEWOOD 17 WEST ENGLEWOOD 17 WEST ENGLEWOOD 17 WEST ENGLEWOOD 17 CHATHAM 17 GREATER GRAND CROSSING 17 ENGLEWOOD 17 WEST ENGLEWOOD 17 CHATHAM 17 WEST ENGLEWOOD 17 AUBURN GRESHAM 17 WEST ENGLEWOOD 17 AUBURN GRESHAM 17 WEST ENGLEWOOD 17 ENGLEWOOD 17 ENGLEWOOD 18 WEST ENGLEWOOD 19 WEST ENGLEWOOD 17 AUBURN GRESHAM 17 WEST ENGLEWOOD 17 ENGLEWOOD 18 MEGLEWOOD 19 WEST ENGLEWOOD 10 WEST ENGLEWOOD 10 WEST ENGLEWOOD 10 WEST ENGLEWOOD 11 WEST ENGLEWOOD 11 WEST ENGLEWOOD 11 WEST ENGLEWOOD 11 WEST ENGLEWOOD | Partially Verified Partially Verified Unverified | | |
| 20-19-323-039-0000 20-19-426-019-0000 20-30-121-048-0000 20-19-422-039-0000 20-20-314-010-0000 20-28-311-005-0000 20-28-311-005-0000 20-28-311-005-0000 20-29-219-036-0000 20-30-205-047-0000 20-30-200-046-0000 20-19-420-004-0000 20-19-430-029-0000 20-19-336-013-0000 20-28-300-012-0000 20-19-311-010-0000 20-28-300-0000 20-19-410-0000 20-306-002-0000 20-19-411-002-0000 20-39-411-012-0000 20-39-411-012-0000 20-39-411-012-0000 20-39-411-012-0000 20-39-411-012-0000 20-39-411-012-0000 20-39-411-012-0000 20-39-415-022-0000 20-39-420-0000 20-39-431-012-0000 20-39-431-012-0000 20-39-431-012-0000 20-39-431-012-0000 20-39-431-012-0000 20-39-431-012-0000 20-39-431-012-0000 20-39-431-012-0000 20-39-431-012-0000 20-39-431-012-0000 | 7043 S WOLCOTT AVE 7358 S SEELEY AVE 6938 S MARSHIFLED AVE 6827 S THROOP ST 523 W 80TH ST 7600 S NORMAL AVE 7302 S MORGAN ST 6756 S RACINE AVE 7114 S PAULINA ST 71158 S WINCHESTER AVE 1751 W 69TH ST 6830 S THROOP ST 7545 S HALSTED ST 7024 S MARSHIFLED AVE 2025 W 70TH ST 7735 S STEWART AVE 1253 W MARQUETTE RD 1842 W 69TH ST 6920 S PAULINA ST 8047 S PARNELL AVE 1823 W 69TH ST 7614 S HALSTED ST 1743 W 69TH ST 7615 S PEORIA ST 77123 S FIELDING AVE | Owned by City | RS-3 RS-2 RS-3 RS-3 RS-3 RS-3 RS-3 RS-2 RS-2 RS-2 RS-3 B1-2 RS-3 RS-3 RS-3 RS-3 RS-3 RS-3 RS-3 RS-3 | 17 WEST ENGLEWOOD 17 WEST ENGLEWOOD 17 WEST ENGLEWOOD 17 WEST ENGLEWOOD 17 CHATHAM 17 GREATER GRAND CROSSING 17 ENGLEWOOD 17 WEST ENGLEWOOD 17 AUBURN GRESHAM 17 WEST ENGLEWOOD 17 ENGLEWOOD 17 GREATER GRAND CROSSING | Partially Verified Partially Verified Unverified Partially Verified Unverified | | |
| 20-19-323-039-0000 20-19-426-019-0000 20-30-121-048-0000 20-19-422-039-0000 20-20-314-010-0000 20-33-112-002-0000 20-28-311-005-0000 20-29-219-036-0000 20-30-205-047-0000 20-30-205-047-0000 20-30-200-046-0000 20-19-420-004-0000 20-19-430-009-0000 20-19-430-029-0000 20-19-430-029-0000 20-19-431-0000 20-28-311-012-0000 20-19-410-042-0000 20-19-411-002-0000 20-19-411-002-0000 20-19-411-002-0000 20-19-411-002-0000 20-19-411-002-0000 20-19-411-002-0000 20-19-411-002-0000 20-19-411-002-0000 20-19-411-002-0000 20-29-411-002-0000 20-29-411-002-0000 20-29-218-020-0000 20-29-218-020-0000 20-29-218-020-0000 20-29-218-018-010000 20-29-218-010000 | 7043 S WOLCOTT AVE 7358 S SEELEY AVE 6338 S MARSHFIELD AVE 6827 S THROOP ST 7600 S NORMAL AVE 7302 S MORGAN ST 6756 S RACINE AVE 7114 S PAULINA ST 7158 S WINCHESTER AVE 1751 W 697H ST 6830 S THROOP ST 7545 S HALSTED ST 7024 S MARSHFIELD AVE 2025 W 70TH ST 7735 S STEWART AVE 1253 W MARQUETTE RD 1842 W 697H ST 6920 S PAULINA ST 6920 S PAULINA ST 1743 S S STEWART AVE 1253 W MARQUETTE RD 1842 W 697H ST 6920 S PAULISA ST 6920 S PAULISA ST 7406 S PEORIA ST 7406 S PEORIA ST 7438 W 697H ST 7406 S PEORIA ST 7438 S FIELDING AVE 73314 S PEORIA ST | Owned by City | RS-3 RS-2 RS-3 RS-3 RS-3 RS-3 RS-2 RS-2 RS-2 RS-3 RS-3 RS-3 RS-3 RS-3 RS-3 RS-3 RS-3 | 17 WEST ENGLEWOOD 17 WEST ENGLEWOOD 17 WEST ENGLEWOOD 17 WEST ENGLEWOOD 17 CHATHAM 17 GREATER GRAND CROSSING 17 ENGLEWOOD 17 WEST ENGLEWOOD 17 CHATHAM 17 WEST ENGLEWOOD 17 AUBURN GRESHAM 17 WEST ENGLEWOOD 17 ENGLEWOOD 17 ENGLEWOOD 17 ENGLEWOOD 17 GREATER GRAND CROSSING 17 ENGLEWOOD | Partially Verified Partially Verified Unverified | | |
| 20-19-323-039-0000 20-19-426-019-0000 20-30-121-048-0000 20-19-422-039-0000 20-20-314-010-0000 20-28-311-005-0000 20-28-311-005-0000 20-28-311-005-0000 20-29-219-036-0000 20-30-205-047-0000 20-30-200-046-0000 20-19-420-004-0000 20-19-430-029-0000 20-19-336-013-0000 20-28-300-012-0000 20-19-311-010-0000 20-28-300-0000 20-19-410-0000 20-306-002-0000 20-19-411-002-0000 20-39-411-012-0000 20-39-411-012-0000 20-39-411-012-0000 20-39-411-012-0000 20-39-411-012-0000 20-39-411-012-0000 20-39-411-012-0000 20-39-415-022-0000 20-39-420-0000 20-39-431-012-0000 20-39-431-012-0000 20-39-431-012-0000 20-39-431-012-0000 20-39-431-012-0000 20-39-431-012-0000 20-39-431-012-0000 20-39-431-012-0000 20-39-431-012-0000 20-39-431-012-0000 | 7043 S WOLCOTT AVE 7358 S SEELEY AVE 6938 S MARSHIFLED AVE 6827 S THROOP ST 523 W 80TH ST 7600 S NORMAL AVE 7302 S MORGAN ST 6756 S RACINE AVE 7114 S PAULINA ST 71158 S WINCHESTER AVE 1751 W 69TH ST 6830 S THROOP ST 7545 S HALSTED ST 7024 S MARSHIFLED AVE 2025 W 70TH ST 7735 S STEWART AVE 1253 W MARQUETTE RD 1842 W 69TH ST 6920 S PAULINA ST 8047 S PARNELL AVE 1823 W 69TH ST 7614 S HALSTED ST 1743 W 69TH ST 7615 S PEORIA ST 77123 S FIELDING AVE | Owned by City | RS-3 RS-2 RS-3 RS-3 RS-3 RS-3 RS-3 RS-2 RS-2 RS-2 RS-3 B1-2 RS-3 RS-3 RS-3 RS-3 RS-3 RS-3 RS-3 RS-3 | 17 WEST ENGLEWOOD 17 WEST ENGLEWOOD 17 WEST ENGLEWOOD 17 WEST ENGLEWOOD 17 CHATHAM 17 GREATER GRAND CROSSING 17 ENGLEWOOD 17 WEST ENGLEWOOD 17 AUBURN GRESHAM 17 WEST ENGLEWOOD 17 ENGLEWOOD 17 GREATER GRAND CROSSING | Partially Verified Partially Verified Unverified Partially Verified Unverified | | |
| 20-19-323-039-0000 20-19-426-019-0000 20-30-121-048-0000 20-19-422-039-0000 20-20-314-010-0000 20-33-112-002-0000 20-28-311-005-0000 20-28-311-005-0000 20-30-205-047-0000 20-30-205-047-0000 20-30-205-047-0000 20-31-3030-0000 20-19-420-004-0000 20-19-430-029-0000 20-19-430-029-0000 20-19-430-029-0000 20-19-410-020-0000 20-19-410-020-0000 20-19-410-020-0000 20-19-410-020-0000 20-19-410-0000 20-29-3112-012-0000 20-29-318-011-0000 20-29-228-020-0000 20-29-3318-011-0000 20-29-3211-021-0000 20-29-311-021-0000 20-29-311-021-0000 20-29-3130-0000 20-29-3130-0000 20-29-3130-0000 20-29-3130-0000 20-29-3130-0000 20-29-3130-0000 20-29-3130-0000 20-29-3130-0000 20-29-311-023-0000 20-29-311-023-0000 20-29-311-023-0000 | 7043 S WOLCOTT AVE 7358 S SEELEY AVE 6338 S MARSHFIELD AVE 6827 S THROOP ST 523 W 80TH ST 7600 S NORMAL AVE 7302 S MORGAN ST 6756 S RACINE AVE 7314 S PAULINA ST 7158 S WINCHESTER AVE 1714 S PAULINA ST 7158 S WINCHESTER AVE 1751 W 69TH ST 6830 S THROOP ST 7545 S HALSTED ST 7024 S MARSHFIELD AVE 2025 W 70TH ST 7735 S STEWART AVE 1253 W MARQUETTE RD 1842 W 69TH ST 6920 S PAULINA ST 6920 S PAULINA ST 6920 S PAULINA ST 7614 S HALSTED ST 7748 S FIELDING AVE 7314 S PEORIA ST 7723 S FIELDING AVE 7314 S PEORIA ST 1650 W 71ST ST 6944 S PAULINA ST 66412 S LOOMIS BLVD | Owned by City | RS-3 RS-2 RS-3 RS-3 RS-3 RS-3 RS-3 RS-2 RS-2 RS-3 RS-3 RS-3 RS-3 RS-3 RS-3 RS-3 RS-3 | 17 WEST ENGLEWOOD 17 WEST ENGLEWOOD 17 WEST ENGLEWOOD 17 WEST ENGLEWOOD 17 CHATHAM 17 GREATER GRAND CROSSING 17 ENGLEWOOD 17 WEST ENGLEWOOD 17 CHATHAM 17 WEST ENGLEWOOD 17 CHATHAM 17 WEST ENGLEWOOD 17 GREATER GRAND CROSSING 17 ENGLEWOOD 17 GREATER GRAND CROSSING 17 ENGLEWOOD 17 ENGLEWOOD 17 ENGLEWOOD 17 ENGLEWOOD 17 WEST ENGLEWOOD | Partially Verified Partially Verified Unverified | | |
| 20-19-323-039-0000 20-19-426-019-0000 20-30-121-048-0000 20-19-422-039-0000 20-20-314-010-0000 20-33-112-002-0000 20-28-311-005-0000 20-29-219-036-0000 20-30-205-047-0000 20-30-205-047-0000 20-30-205-047-0000 20-313-030-0000 20-19-431-0000 20-19-431-0000 20-19-431-0000 20-19-431-0000 20-19-431-0000 20-19-431-0000 20-19-431-0000 20-19-431-0000 20-19-431-0000 20-19-411-0000 20-19-411-0000 20-19-411-0000 20-19-411-0000 20-19-411-0000 20-19-411-0000 20-19-411-0000 20-19-411-0000 20-19-411-0000 20-19-411-00000 20-19-411-0000 20-19-411-0000 20-19-411-0000 20-19-411-0000 20-19-411-0000 20-19-411-0000 20-19-411-0000 20-19-411-0000 20-19-411-0000 20-19-411-0000 20-19-411-0000 20-19-411-0000 20-19-411-0000 20-19-411-0000 20-19-411-0000 20-19-411-0000 20-19-411-00000 20-19-411-0000 | 7043 S WOLCOTT AVE 7358 S SEELEY AVE 6938 S MARSHFIELD AVE 6938 S MARSHFIELD AVE 6938 S MARSHFIELD AVE 6938 S MORTH ST 7600 S NORMAL AVE 7302 S MORGAN ST 6756 S RACINE AVE 7114 S PAULINA ST 7158 S WINCHESTER AVE 1751 W 69TH ST 6830 S THROOP ST 7545 S HALSTED ST 7024 S MARSHFIELD AVE 2025 W 70TH ST 7735 S STEWART AVE 1253 W MARQUETTE RD 1842 W 69TH ST 6920 S PAULINA ST 6940 S PAULINA ST 7614 S HALSTED ST 7743 K 69TH ST 77614 S HALSTED ST 77614 S HALSTED ST 77614 S HALSTED ST 77615 S FERDING ST 77615 S FERDING ST 77616 S PEORIA ST 77616 S PEORIA ST 77616 S PEORIA ST 1650 W 71ST ST 6944 S PAULINA ST 6612 S LOOMIS BLVD 7028 S MARSHFIELD AVE | Owned by City | RS-3 RS-2 RS-3 RS-3 RS-3 RS-3 RS-2 RS-2 RS-2 RS-3 B1-2 RS-3 RS-3 RS-3 RS-3 RS-3 RS-3 RS-3 RS-3 | 17 WEST ENGLEWOOD 17 WEST ENGLEWOOD 17 WEST ENGLEWOOD 17 WEST ENGLEWOOD 17 CHATHAM 17 GREATER GRAND CROSSING 17 ENGLEWOOD 17 WEST ENGLEWOOD 17 CHATHAM 17 WEST ENGLEWOOD 17 GREATER GRAND CROSSING 17 WEST ENGLEWOOD 17 GREATER GRAND CROSSING 17 WEST ENGLEWOOD 17 GREATER GRAND CROSSING 17 ENGLEWOOD 17 WEST ENGLEWOOD | Partially Verified Partially Verified Unverified | | |
| 20-19-323-039-0000 20-19-426-019-0000 20-30-121-048-0000 20-19-422-039-0000 20-20-314-010-0000 20-28-311-005-0000 20-28-311-005-0000 20-28-311-005-0000 20-29-219-036-0000 20-30-200-046-0000 20-30-200-046-0000 20-19-420-004-0000 20-19-430-031-0000 20-19-430-039-0000 20-19-430-039-0000 20-19-430-039-0000 20-19-430-039-0000 20-19-431-030-0000 20-33-112-012-0000 20-33-112-012-0000 20-39-410-0000 20-39-410-0000 20-39-410-0000 20-39-410-0000 20-39-410-0000 20-39-411-0000 20-39-411-0000 20-39-411-0000 20-39-411-0000 20-39-411-0000 20-39-411-0000 20-39-411-0000 20-39-411-0000 20-39-411-0000 20-39-411-0000 20-39-411-0000 20-39-411-0000 20-39-411-0000 20-39-411-0000 20-39-411-0000 20-39-411-0000 20-39-411-0000 20-39-411-0000 20-39-430-031-0000 20-19-430-031-0000 20-39-430-031-0000 20-39-430-031-0000 | 7043 S WOLCOTT AVE 7358 S SEELEY AVE 6938 S MARSHEIELD AVE 6827 S THROOP ST 523 W 80TH ST 7600 S NORMAL AVE 7302 S MORGAN ST 6756 S RACINE AVE 7114 S PAULINA ST 7158 S WINCHESTER AVE 1751 W 69TH ST 6830 S THROOP ST 7545 S HALSTED ST 7024 S MARSHFIELD AVE 2025 W 70TH ST 7735 S STEWART AVE 1253 W MARQUETTE RD 1842 W 69TH ST 6920 S PAULINA ST 8047 S PARNELL AVE 1233 W 69TH ST 7614 S HALSTED ST 7723 S FIELDING AVE 7314 S PEORIA ST 7723 S FIELDING AVE 7314 S PEORIA ST 1650 W 715T ST 6944 S PAULINA ST 6944 S PAULINA ST 6954 S PAULINA ST 6964 S PAULINA ST 6975 S FIELDING AVE 7314 S PEORIA ST 6976 S PAULINA ST 6976 S PAULINA ST 6977 S S STEWART AVE 7777 S S STEWART S S 6977 S S STEWART S S 6978 | Owned by City | RS-3 RS-3 RS-3 RS-3 RS-3 RS-3 RS-3 RS-2 RS-2 RS-2 RS-3 B1-2 RS-3 RS-3 RS-3 RS-3 RS-3 RS-3 RS-3 RS-3 | 17 WEST ENGLEWOOD 17 WEST ENGLEWOOD 17 WEST ENGLEWOOD 17 WEST ENGLEWOOD 17 CHATHAM 17 GREATER GRAND CROSSING 17 ENGLEWOOD 17 WEST ENGLEWOOD 17 GREATER GRAND CROSSING 17 WEST ENGLEWOOD 17 GREATER GRAND CROSSING 17 ENGLEWOOD 17 GREATER GRAND CROSSING 17 ENGLEWOOD 17 WEST ENGLEWOOD 17 GREATER GRAND CROSSING | Partially Verified Partially Verified Unverified Partially Verified Partially Verified Unverified | | |
| 20-19-323-039-0000 20-19-426-019-0000 20-30-121-048-0000 20-19-422-039-0000 20-20-314-010-0000 20-33-112-002-0000 20-28-311-005-0000 20-28-311-005-0000 20-30-205-047-0000 20-30-205-047-0000 20-30-205-047-0000 20-31-3030-0000 20-19-420-004-0000 20-19-430-029-0000 20-19-430-029-0000 20-19-430-029-0000 20-19-410-020-0000 20-19-410-020-0000 20-19-410-020-0000 20-19-410-020-0000 20-29-3112-012-0000 20-29-3118-011-0000 20-29-228-020-0000 20-29-3118-011-0000 20-29-228-020-0000 20-19-430-038-0000 20-19-431-038-0000 20-19-431-038-0000 20-19-431-038-0000 20-19-431-038-0000 20-19-431-038-0000 20-19-431-038-0000 20-19-431-038-0000 20-19-431-038-0000 20-19-431-038-0000 20-19-431-038-0000 20-19-431-038-0000 20-19-431-038-0000 20-19-431-038-0000 20-19-431-038-0000 20-19-431-038-0000 20-19-431-038-0000 20-19-431-038-0000 20-19-431-038-0000 20-19-431-038-0000 20-19-431-038-0000 20-19-431-038-0000 20-19-431-038-0000 20-28-320-010-0000 20-28-320-010-0000 | 7043 S WOLCOTT AVE 7358 S SEELEY AVE 6338 S MARSHFIELD AVE 6827 S THROOP ST 7600 S NORMAL AVE 7302 S MORGAN ST 6756 S RACINE AVE 7314 S PAULINA ST 7158 S WINCHESTER AVE 7151 W 69TH ST 6830 S THROOP ST 7545 S HALSTED ST 7024 S MARSHFIELD AVE 2025 W 70TH ST 7735 S STEWART AVE 1253 W MARQUETTE RD 1842 W 69TH ST 6920 S PAULINA ST 6920 S PAULINA ST 7735 S STEWART AVE 1823 W 69TH ST 7614 S HALSTED ST 7614 S HALSTED ST 7614 S HALSTED ST 7614 S PORIA ST 7615 S PEORIA ST 7723 S FIELDING AVE 1823 W 69TH ST 7616 S PEORIA ST 1650 W 71ST ST 6644 S PAULINA ST 6812 S LOOMIS BLVD 7028 S MARSHFIELD AVE 7038 S MARSHFIELD AVE 7038 S MARSHFIELD AVE 7038 S MARSHFIELD AVE 7038 S STEWART AVE | Owned by City | RS-3 RS-2 RS-3 RS-3 RS-3 RS-3 RS-2 RS-2 RS-2 RS-3 RS-3 RS-3 RS-3 RS-3 RS-3 RS-3 RS-3 | 17 WEST ENGLEWOOD 17 WEST ENGLEWOOD 17 WEST ENGLEWOOD 17 WEST ENGLEWOOD 17 CHATHAM 17 GREATER GRAND CROSSING 17 ENGLEWOOD 17 WEST ENGLEWOOD 17 CHATHAM 17 WEST ENGLEWOOD 17 CHATHAM 17 WEST ENGLEWOOD 17 GREATER GRAND CROSSING 17 ENGLEWOOD 17 ENGLEWOOD 17 ENGLEWOOD 17 WEST ENGLEWOOD 17 GREATER GRAND CROSSING 17 WEST ENGLEWOOD 17 WEST ENGLEWOOD 17 WEST ENGLEWOOD | Partially Verified Partially Verified Unverified | | |
| 20-19-323-039-0000 20-19-426-019-0000 20-30-121-048-0000 20-19-422-039-0000 20-20-314-010-0000 20-28-311-005-0000 20-28-311-005-0000 20-28-311-005-0000 20-29-219-036-0000 20-30-200-046-0000 20-30-200-046-0000 20-19-420-004-0000 20-19-430-031-0000 20-19-430-039-0000 20-19-430-039-0000 20-19-430-039-0000 20-19-430-039-0000 20-19-431-030-0000 20-33-112-012-0000 20-33-112-012-0000 20-39-410-0000 20-39-410-0000 20-39-410-0000 20-39-410-0000 20-39-410-0000 20-39-411-0000 20-39-411-0000 20-39-411-0000 20-39-411-0000 20-39-411-0000 20-39-411-0000 20-39-411-0000 20-39-411-0000 20-39-411-0000 20-39-411-0000 20-39-411-0000 20-39-411-0000 20-39-411-0000 20-39-411-0000 20-39-411-0000 20-39-411-0000 20-39-411-0000 20-39-411-0000 20-39-430-031-0000 20-19-430-031-0000 20-39-430-031-0000 20-39-430-031-0000 | 7043 S WOLCOTT AVE 7358 S SEELEY AVE 6938 S MARSHEIELD AVE 6827 S THROOP ST 523 W 80TH ST 7600 S NORMAL AVE 7302 S MORGAN ST 6756 S RACINE AVE 7114 S PAULINA ST 7158 S WINCHESTER AVE 1751 W 69TH ST 6830 S THROOP ST 7545 S HALSTED ST 7024 S MARSHFIELD AVE 2025 W 70TH ST 7735 S STEWART AVE 1253 W MARQUETTE RD 1842 W 69TH ST 6920 S PAULINA ST 8047 S PARNELL AVE 1233 W 69TH ST 7614 S HALSTED ST 7723 S FIELDING AVE 7314 S PEORIA ST 7723 S FIELDING AVE 7314 S PEORIA ST 1650 W 715T ST 6944 S PAULINA ST 6944 S PAULINA ST 6954 S PAULINA ST 6964 S PAULINA ST 6975 S FIELDING AVE 7314 S PEORIA ST 6976 S PAULINA ST 6976 S PAULINA ST 6977 S S STEWART AVE 7777 S S STEWART S S 6977 S S STEWART S S 6978 | Owned by City | RS-3 RS-3 RS-3 RS-3 RS-3 RS-3 RS-3 RS-2 RS-2 RS-2 RS-3 B1-2 RS-3 RS-3 RS-3 RS-3 RS-3 RS-3 RS-3 RS-3 | 17 WEST ENGLEWOOD 17 WEST ENGLEWOOD 17 WEST ENGLEWOOD 17 WEST ENGLEWOOD 17 CHATHAM 17 GREATER GRAND CROSSING 17 ENGLEWOOD 17 WEST ENGLEWOOD 17 GREATER GRAND CROSSING 17 WEST ENGLEWOOD 17 GREATER GRAND CROSSING 17 ENGLEWOOD 17 GREATER GRAND CROSSING 17 ENGLEWOOD 17 WEST ENGLEWOOD 17 GREATER GRAND CROSSING | Partially Verified Partially Verified Unverified Partially Verified Partially Verified Unverified | | |
| 20-19-323-039-0000 20-19-426-019-0000 20-30-121-048-0000 20-19-422-039-0000 20-20-314-010-0000 20-28-311-002-0000 20-28-311-002-0000 20-28-311-005-0000 20-30-205-047-0000 20-30-205-047-0000 20-30-205-047-0000 20-31-3030-0000 20-19-420-004-0000 20-19-430-029-0000 20-19-430-029-0000 20-19-430-029-0000 20-19-431-025-0000 20-19-410-025-0000 20-19-410-025-0000 20-19-421-030-0000 20-29-415-022-0000 20-29-228-020-0000 20-29-228-020-0000 20-29-311-023-0000 20-29-311-023-0000 20-29-311-023-0000 20-29-311-030-0000 20-29-311-030-0000 20-29-311-030-0000 20-29-311-030-0000 20-29-311-030-0000 20-29-311-030-0000 20-29-311-030-0000 20-19-421-030-0000 20-19-430-038-0000 20-19-430-038-0000 20-19-430-038-0000 20-19-430-038-0000 20-19-430-038-0000 20-19-430-038-0000 20-19-430-038-0000 20-19-430-038-0000 20-19-430-038-0000 20-19-430-038-0000 20-19-430-038-0000 20-19-430-038-0000 20-19-430-038-0000 20-19-430-038-0000 20-19-430-038-0000 20-19-430-038-0000 20-19-430-038-0000 20-19-430-038-0000 20-19-430-038-0000 20-19-430-038-0000 20-19-430-038-0000 20-19-430-038-0000 20-19-430-038-0000 20-19-326-003-0000 | 7043 S WOLCOTT AVE 7358 S SEELEY AVE 6338 S MARSHFIELD AVE 6827 S THROOP ST 7600 S NORMAL AVE 7302 S MORGAN ST 6756 S RACINE AVE 7314 S PAULINA ST 7158 S WINCHESTER AVE 7151 W 69TH ST 6830 S THROOP ST 7545 S HALSTED ST 7024 S MARSHFIELD AVE 2025 W 70TH ST 7735 S STEWART AVE 1253 W MARQUETTE RD 1842 W 69TH ST 6920 S PAULINA ST 6920 S PAULINA ST 7735 S STEWART AVE 1823 W 69TH ST 7614 S HALSTED ST 7614 S HALSTED ST 7614 S HALSTED ST 7614 S PORIAL ST 7614 S PORIAL ST 7614 S PAULINA ST 6920 S PAULINA ST 6920 S PAULINA ST 6920 S PAULINA ST 6920 S PAULINA ST 6931 S PEORIA ST 7614 S HALSTED ST 7723 S FIELDING AVE 7723 S FIELDING AVE 7723 S STEWART AVE 7035 S HERMITAGE AVE 7002 S HONORE ST 2012 W 70TH PL 2118 W 69TH PL | Owned by City | RS-3 RS-3 RS-3 RS-3 RS-3 RS-3 RS-3 RS-2 RS-2 RS-2 RS-3 RS-3 RS-3 RS-3 RS-3 RS-3 RS-3 RS-3 | 17 WEST ENGLEWOOD 17 WEST ENGLEWOOD 17 WEST ENGLEWOOD 17 WEST ENGLEWOOD 17 CHATHAM 17 GREATER GRAND CROSSING 17 ENGLEWOOD 17 WEST ENGLEWOOD 17 CHATHAM 17 WEST ENGLEWOOD 17 GREATER GRAND CROSSING 17 ENGLEWOOD 17 WEST ENGLEWOOD | Partially Verified Partially Verified Unverified | | |
| 20-19-323-039-0000 20-19-426-019-0000 20-19-426-019-0000 20-33-112-002-0000 20-20-314-010-0000 20-23-3112-002-0000 20-28-311-005-0000 20-28-311-005-0000 20-39-2019-036-0000 20-39-200-046-0000 20-39-200-046-0000 20-19-420-004-0000 20-19-420-004-0000 20-19-430-029-0000 20-19-430-029-0000 20-19-430-029-0000 20-19-410-042-0000 20-19-410-042-0000 20-19-410-0000 20-19-410-0000 20-19-410-0000 20-19-410-0000 20-19-410-0000 20-19-410-0000 20-19-410-0000 20-19-410-0000 20-19-410-0000 20-19-410-0000 20-19-410-0000 20-19-410-0000 20-29-221-0000 20-19-421-00000 20-19-421-00000 20-19-421-00000 20-19-421-00000 20-19-421-00000 20-19-421-00000 20-19-421-00000 20-19-421-000000 20-19-421-000000 20-19-421-00000000 20-19-421-000000 20-19-421-000000 20-19-421-000000 20-19-421-000000 20-19-421-000000 20-19-336-001-00000 20-19-336-001-00000 20-19-336-001-00000 20-19-336-001-00000 | 7043 S WOLCOTT AVE 7358 S SEELEY AVE 6938 S MARSHFIELD AVE 6938 S MARSHFIELD AVE 6938 S MARSHFIELD AVE 6827 S THROOP ST 523 W 80TH ST 7600 S NORMAL AVE 7302 S MORGAN ST 6756 S RACINE AVE 7114 S PAULINA ST 7158 S WINCHESTER AVE 1751 W 69TH ST 7658 S HALSTED ST 7024 S MARSHFIELD AVE 2025 W 70TH ST 7735 S STEWART AVE 1253 W MARQUETTE RD 1842 W 69TH ST 6920 S PAULINA ST 8047 S PARNELL AVE 1823 W 69TH ST 7614 S HALSTED ST 7735 S FIELDING AVE 7814 S POENIA ST 7735 S FIELDING AVE 7814 S POENIA ST 7735 S FIELDING AVE 7814 S PEORIA ST 1650 W 715T ST 6944 S PAULINA ST 6945 S PEORIA ST 1650 W 715T ST 6944 S PAULINA ST 6912 S LOOMIS BLVD 7028 S MARSHFIELD AVE 7708 S STEWART AVE 7708 S HERMITAGE AVE 7709 S HERMITAGE AVE 7709 S HERMITAGE AVE 7701 S HONORE ST 2011 W 70TH PL 2118 W 69TH PL 1715 W 69TH ST | Owned by City | RS-3 RS-3 RS-3 RS-3 RS-3 RS-3 RS-3 RS-2 RS-2 RS-2 RS-2 RS-3 B1-2 RS-3 RS-3 RS-3 RS-3 RS-3 RS-3 RS-3 RS-3 | 17 WEST ENGLEWOOD 17 WEST ENGLEWOOD 17 WEST ENGLEWOOD 17 WEST ENGLEWOOD 17 CHATHAM 17 GREATER GRAND CROSSING 17 ENGLEWOOD 17 WEST ENGLEWOOD 17 CHATHAM 17 WEST ENGLEWOOD 17 GREATER GRAND CROSSING 17 ENGLEWOOD 17 ENGLEWOOD 17 ENGLEWOOD 17 WEST ENGLEWOOD | Partially Verified Partially Verified Unverified | | |
| 20-19-323-039-0000 20-19-426-019-0000 20-19-426-019-0000 20-30-121-1048-0000 20-19-422-039-0000 20-20-314-010-0000 20-331-112-002-0000 20-28-311-005-0000 20-29-219-036-0000 20-30-205-047-0000 20-30-205-047-0000 20-30-205-047-0000 20-313-030-0000 20-19-430-0012-0000 20-19-430-021-0000 20-19-430-021-0000 20-19-431-030-0000 20-19-431-030-0000 20-19-431-030-0000 20-19-431-030-0000 20-29-415-022-0000 20-19-421-0000 20-29-218-0000 20-29-218-0000 20-29-218-0000 20-29-311-030-0000 20-29-311-030-0000 20-29-311-030-0000 20-29-311-030-0000 20-29-311-030-0000 20-29-311-030-0000 20-29-311-030-0000 20-29-311-030-0000 20-29-311-030-0000 20-29-311-030-0000 20-29-311-030-0000 20-29-311-030-0000 20-29-311-030-0000 20-29-311-030-0000 20-19-430-031-0000 20-19-430-031-0000 20-19-430-031-0000 20-19-426-026-0000 20-19-326-003-0000 20-19-326-003-0000 20-19-321-00000 20-19-321-00000 20-19-321-00000 20-19-321-00000 20-19-321-00000 | 7043 S WOLCOTT AVE 7358 S SEELEY AVE 6338 S MARSHFIELD AVE 6827 S THROOP ST 7600 S NORMAL AVE 7302 S MORGAN ST 6756 S RACINE AVE 7114 S PAULINA ST 7158 S WINCHESTER AVE 1751 W 69TH ST 6830 S THROOP ST 7754 S HALSTED ST 7024 S MARSHFIELD AVE 2025 W 70TH ST 7735 S STEWART AVE 1253 W MARQUETTE RD 1842 W 69TH ST 6920 S PAULINA ST 8047 S PARNELL AVE 1823 W 69TH ST 7406 S PEORIA ST 1743 W 69TH ST 1743 S PEORIA ST 1650 W 715T ST 6812 S LOOMIS BLVD 7028 S MARSHFIELD NC 7723 S FIELDING AVE 7314 S PEORIA ST 1650 W 715T ST 6812 S LOOMIS BLVD 7028 S MARSHFIELD AVE 7039 S HERMITAGE AVE 7039 S HERMITAGE AVE 7039 S HERMITAGE AVE 7039 S HERMITAGE AVE 7032 S HONORE ST 2012 W 70TH PL 2118 W 69TH ST 1214 W 69TH ST 1214 W 69TH ST | Owned by City | RS-3 RS-3 RS-3 RS-3 RS-3 RS-3 RS-3 RS-2 RS-2 RS-2 RS-2 RS-3 RS-3 RS-3 RS-3 RS-3 RS-3 RS-3 RS-3 | 17 WEST ENGLEWOOD 17 WEST ENGLEWOOD 17 WEST ENGLEWOOD 17 WEST ENGLEWOOD 17 CHATHAM 17 GREATER GRAND CROSSING 17 ENGLEWOOD 17 WEST ENGLEWOOD 17 CHATHAM 17 WEST ENGLEWOOD 17 GREATER GRAND CROSSING 17 ENGLEWOOD 17 GREATER GRAND CROSSING 17 WEST ENGLEWOOD | Partially Verified Partially Verified Unverified | | |
| 20-19-323-039-0000 20-19-426-019-0000 20-30-121-048-0000 20-19-422-039-0000 20-20-314-010-0000 20-28-311-002-0000 20-28-311-002-0000 20-28-311-005-0000 20-29-219-036-0000 20-30-200-046-0000 20-30-200-046-0000 20-19-420-004-0000 20-19-430-029-0000 20-19-430-029-0000 20-19-430-029-0000 20-19-431-022-0000 20-19-431-022-0000 20-19-419-002-0000 20-19-419-002-0000 20-19-419-002-0000 20-29-318-011-0000 20-29-228-020-0000 20-19-430-038-0000 20-19-430-038-0000 20-19-430-038-0000 20-19-430-038-0000 20-19-430-038-0000 20-19-430-038-0000 20-19-430-038-0000 20-19-430-038-0000 20-19-430-038-0000 20-19-430-038-0000 20-19-430-038-0000 20-19-430-038-0000 20-19-430-038-0000 20-19-430-038-0000 20-19-430-038-0000 20-19-430-038-0000 20-19-430-038-0000 20-19-430-038-0000 20-19-430-038-0000 20-19-430-038-0000 20-19-430-038-0000 20-19-430-038-0000 20-19-430-038-0000 20-19-430-038-0000 20-19-432-038-0000 20-19-432-038-0000 20-19-432-038-0000 20-19-432-038-0000 20-19-432-038-0000 20-19-432-038-0000 20-19-432-038-0000 20-19-432-038-0000 20-19-432-038-0000 20-19-432-038-0000 20-19-432-038-0000 20-19-332-038-0000 20-19-432-038-0000 20-19-432-038-0000 20-19-432-038-0000 20-19-432-038-0000 20-19-432-038-0000 20-19-432-038-0000 20-19-432-038-0000 20-19-432-038-0000 20-19-432-038-0000 20-19-432-038-0000 20-19-432-038-0000 20-19-432-038-0000 20-19-432-038-0000 20-19-432-038-0000 20-19-432-038-0000 20-19-432-038-0000 | 7043 S WOLCOTT AVE 7358 S SEELEY AVE 6338 S MARSHFIELD AVE 6827 S THROOP ST 523 W 80TH ST 7600 S NORMAL AVE 7302 S MORGAN ST 6756 S RACINE AVE 7114 S PAULINA ST 7158 S WINCHESTER AVE 7151 W 69TH ST 6830 S THROOP ST 7545 S HALSTED ST 7024 S MARSHFIELD AVE 2025 W 70TH ST 7735 S STEWART AVE 1253 W MARQUETTE RD 1842 W 69TH ST 6920 S PAULINA ST 6920 S PAULINA ST 7614 S HALSTED ST 7614 S PEORIA ST 1650 W 71ST ST 6944 S PAULINA ST 6612 S LOOMIS BLVD 7028 S MARSHFIELD AVE 7708 S STEWART AVE 7002 S HONORE ST 2012 W 70TH PL 2118 W 69TH PL 1715 W 69TH PL 1715 W 69TH ST 1241 W 74TH ST 7230 S MARSHFIELD AVE | Owned by City | RS-3 RS-3 RS-3 RS-3 RS-3 RS-3 RS-3 RS-2 RS-2 RS-2 RS-3 RS-3 RS-3 RS-3 RS-3 RS-3 RS-3 RS-3 | 17 WEST ENGLEWOOD 17 WEST ENGLEWOOD 17 WEST ENGLEWOOD 17 WEST ENGLEWOOD 17 CHATHAM 17 GREATER GRAND CROSSING 17 ENGLEWOOD 17 WEST ENGLEWOOD 17 CHATHAM 17 WEST ENGLEWOOD 17 GREATER GRAND CROSSING 17 ENGLEWOOD 17 WEST ENGLEWOOD | Partially Verified Partially Verified Unverified | | |
| 20-19-323-039-0000 20-19-426-019-0000 20-19-426-019-0000 20-30-121-1048-0000 20-19-422-039-0000 20-20-314-010-0000 20-331-112-002-0000 20-28-311-005-0000 20-29-219-036-0000 20-30-205-047-0000 20-30-205-047-0000 20-30-205-047-0000 20-313-030-0000 20-19-430-0012-0000 20-19-430-021-0000 20-19-430-021-0000 20-19-431-030-0000 20-19-431-030-0000 20-19-431-030-0000 20-19-431-030-0000 20-29-415-022-0000 20-19-421-0000 20-29-218-0000 20-29-218-0000 20-29-218-0000 20-29-311-030-0000 20-29-311-030-0000 20-29-311-030-0000 20-29-311-030-0000 20-29-311-030-0000 20-29-311-030-0000 20-29-311-030-0000 20-29-311-030-0000 20-29-311-030-0000 20-29-311-030-0000 20-29-311-030-0000 20-29-311-030-0000 20-29-311-030-0000 20-29-311-030-0000 20-19-430-031-0000 20-19-430-031-0000 20-19-430-031-0000 20-19-426-026-0000 20-19-326-003-0000 20-19-326-003-0000 20-19-321-00000 20-19-321-00000 20-19-321-00000 20-19-321-00000 20-19-321-00000 | 7043 S WOLCOTT AVE 7358 S SEELEY AVE 6338 S MARSHFIELD AVE 6827 S THROOP ST 7600 S NORMAL AVE 7302 S MORGAN ST 6756 S RACINE AVE 7114 S PAULINA ST 7158 S WINCHESTER AVE 1751 W 69TH ST 6830 S THROOP ST 7754 S HALSTED ST 7024 S MARSHFIELD AVE 2025 W 70TH ST 7735 S STEWART AVE 1253 W MARQUETTE RD 1842 W 69TH ST 6920 S PAULINA ST 8047 S PARNELL AVE 1823 W 69TH ST 7406 S PEORIA ST 1743 W 69TH ST 1743 S PEORIA ST 1650 W 715T ST 6812 S LOOMIS BLVD 7028 S MARSHFIELD NC 7723 S FIELDING AVE 7314 S PEORIA ST 1650 W 715T ST 6812 S LOOMIS BLVD 7028 S MARSHFIELD AVE 7039 S HERMITAGE AVE 7039 S HERMITAGE AVE 7039 S HERMITAGE AVE 7039 S HERMITAGE AVE 7032 S HONORE ST 2012 W 70TH PL 2118 W 69TH ST 1214 W 69TH ST 1214 W 69TH ST | Owned by City | RS-3 RS-3 RS-3 RS-3 RS-3 RS-3 RS-3 RS-2 RS-2 RS-2 RS-2 RS-3 RS-3 RS-3 RS-3 RS-3 RS-3 RS-3 RS-3 | 17 WEST ENGLEWOOD 17 WEST ENGLEWOOD 17 WEST ENGLEWOOD 17 WEST ENGLEWOOD 17 CHATHAM 17 GREATER GRAND CROSSING 17 ENGLEWOOD 17 WEST ENGLEWOOD 17 CHATHAM 17 WEST ENGLEWOOD 17 GREATER GRAND CROSSING 17 ENGLEWOOD 17 GREATER GRAND CROSSING 17 WEST ENGLEWOOD | Partially Verified Partially Verified Unverified | | |
| 20-19-323-039-0000 20-19-426-019-0000 20-31-01-048-0000 20-19-422-039-0000 20-20-314-010-0000 20-331-112-002-0000 20-28-311-005-0000 20-28-311-005-0000 20-29-219-036-0000 20-30-205-047-0000 20-30-205-047-0000 20-313-030-0000 20-19-420-004-0000 20-19-430-029-0000 20-19-336-013-0000 20-28-300-012-0000 20-19-410-0000 20-29-313-010-0000 20-313-112-012-0000 20-313-112-012-0000 20-313-112-012-0000 20-313-112-012-0000 20-313-112-012-0000 20-31-013-013-01000 20-31-013-013-01000 20-31-013-013-01000 20-32-213-013-0000 20-32-213-013-0000 20-19-430-031-0000 20-19-430-031-0000 20-19-430-031-0000 20-19-430-031-0000 20-19-430-031-0000 20-19-430-031-0000 20-19-430-031-0000 20-19-430-031-0000 20-19-336-041-0000 20-19-336-041-0000 20-19-336-041-0000 20-19-326-003-0000 20-19-326-003-0000 20-19-326-003-0000 20-19-326-003-0000 20-19-326-003-0000 20-19-326-003-0000 20-19-326-003-0000 20-19-326-003-0000 20-19-326-003-0000 20-19-326-003-0000 20-19-326-003-0000 20-19-326-003-0000 20-19-326-003-0000 20-19-326-003-0000 20-19-326-003-0000 20-19-326-003-0000 20-19-326-003-0000 20-19-326-003-0000 20-19-326-003-0000 20-19-326-003-0000 20-19-326-003-0000 20-19-326-003-0000 20-19-421-004-0000 20-19-421-004-0000 20-19-421-004-0000 20-19-421-004-0000 20-19-421-004-0000 20-19-421-004-0000 | 7043 S WOLCOTT AVE 7358 S SEELEY AVE 6938 S MARSHFIELD AVE 6938 S MARSHFIELD AVE 6938 S MARSHFIELD AVE 6938 S MARSHFIELD AVE 6827 S THROOP ST 523 W 80TH ST 7600 S NORMAL AVE 7302 S MORGAN ST 6756 S RACINE AVE 7114 S PAULINA ST 7158 S WINCHESTER AVE 1751 W 69TH ST 7645 S HALSTED ST 7024 S MARSHFIELD AVE 2025 W 70TH ST 7735 S STEWART AVE 1253 W MARQUETTE RD 1842 W 69TH ST 6920 S PAULINA ST 8047 S PARNELL AVE 1823 W 69TH ST 7614 S HALSTED ST 7735 S FIELDING AVE 7314 S PEORIA ST 7735 S FIELDING AVE 7314 S PEORIA ST 7735 S FIELDING AVE 7314 S PEORIA ST 6944 S PAULINA ST 6944 S PAULINA ST 6944 S PAULINA ST 6945 S FIEWART AVE 7708 S STEWART AVE 7708 S STEWART AVE 7708 S STEWART AVE 7708 S STEWART AVE 7709 S HERMITAGE AVE 7709 S HERMITAGE AVE 7709 S HERMITAGE AVE 7709 S HERMITAGE AVE 7709 S MARSHFIELD AVE 7708 S MARSHFIELD AVE 7709 S MARSHFIELD AVE | Owned by City | RS-3 RS-3 RS-3 RS-3 RS-3 RS-3 RS-3 RS-2 RS-2 RS-2 RS-3 B1-2 RS-3 RS-3 RS-3 RS-3 RS-3 RS-3 RS-3 RS-3 | 17 WEST ENGLEWOOD 17 WEST ENGLEWOOD 17 WEST ENGLEWOOD 17 WEST ENGLEWOOD 17 CHATHAM 17 GREATER GRAND CROSSING 17 ENGLEWOOD 17 WEST ENGLEWOOD 18 WEST ENGLEWOOD 19 WEST ENGLEWOOD 17 WEST ENGLEWOOD 17 WEST ENGLEWOOD 17 WEST ENGLEWOOD 18 WEST ENGLEWOOD 19 WEST ENGLEWOOD 17 WEST ENGLEWOOD 17 WEST ENGLEWOOD 17 WEST ENGLEWOOD 18 WEST ENGLEWOOD 19 WEST ENGLEWOOD 17 WEST ENGLEWOOD 17 WEST ENGLEWOOD 18 WEST ENGLEWOOD 19 WEST ENGLEWOOD 17 WEST ENGLEWOOD 17 WEST ENGLEWOOD 17 WEST ENGLEWOOD 18 WEST ENGLEWOOD 19 WEST ENGLEWOOD 17 WEST ENGLEWOOD | Partially Verified Partially Verified Unverified | | |
| 20-19-323-039-0000 20-19-426-019-0000 20-31-01-048-0000 20-19-422-039-0000 20-20-314-010-0000 20-28-311-005-0000 20-28-311-005-0000 20-28-311-005-0000 20-28-310-0000 20-30-205-047-0000 20-30-205-047-0000 20-313-030-0000 20-313-030-0000 20-28-310-0000 20-19-420-004-0000 20-19-430-029-0000 20-19-430-029-0000 20-19-430-0000 20-19-430-0000 20-28-310-0000 20-33-3112-012-0000 20-31-312-012-0000 20-31-310-0000 20-31-310-0000 20-31-310-0000 20-31-3112-012-0000 20-31-310-0000 20-31-326-0000 20-32-320-0000 20-32-320-0000 20-32-320-0000 20-32-320-0000 20-31-336-0000 20-31-336-0000 20-31-326-0000 20-31-326-0000 20-31-326-0000 20-31-326-0000 20-31-326-0000 20-31-326-0000 20-31-326-0000 20-31-326-0000 20-31-326-0000 20-31-326-0000 20-31-326-0000 20-31-326-0000 20-31-326-0000 20-31-326-0000 20-31-326-0000 20-31-326-0000 20-31-326-00000 20-31-326-0000 20-31-326-0000 20-31-326-0000 20-31-326-0000 20-31-326-0000 20-31-326-0000 20-31-326-0000 20-31-326-0000 20-31-326-0000 20-31-326-0000 20-31-326-0000 20-31-326-0000 20-31-326-0000 20-31-326-0000 20-31-326-0000 20-31-326-0000 20-31-326-0000 20-31-326-0000 20-31-326-0000 20-31-326-0000 20-31-326-0000 20-31-326-0000 20-31-326-0000 20-31-326-0000 20-31-326-0000 20-31-326-0000 20-31-326-0000 20-31-326-0000 20-31-326-0000 20-31-326-0000 20-31-326-0000 20-31-326-0000 20-31-326-0000 20-31-326-00000 20-31-326-0000 20-31-326-0000 20-31-326-0000 20-31-326-0000 20-31-326-0000 20-31-326-0000 20-31-326-0000 20-31-326-0000 20-31-326-0000 20-31-326-0000 20-31-326-0000 20-31-326-0000 20-31-326-0000 20-31-326-0000 20-31-326-0000 20-31-326-0000 20-31-326-00000 | 7043 S WOLCOTT AVE 7358 S SEELEY AVE 6938 S MARSHFIELD AVE 6938 S MARSHFIELD AVE 6938 S MARSHFIELD AVE 6938 S MORTH ST 7600 S NORMAL AVE 7302 S MORGAN ST 6756 S RACINE AVE 7114 S PAULINA ST 7158 S WINCHESTER AVE 1751 W 69TH ST 7545 S HALSTED ST 7024 S MARSHFIELD AVE 2025 W 70TH ST 7735 S STEWART AVE 1253 W MARQUETTE RD 1842 W 69TH ST 6920 S PAULINA ST 8047 S PARNELL AVE 1823 W 69TH ST 7614 S HALSTED ST 7735 S FIELDING AVE 7314 S POENIA ST 7614 S HALSTED ST 7735 S FIELDING AVE 7314 S PEORIA ST 7735 S FIELDING AVE 7314 S PEORIA ST 7735 S FIELDING AVE 7314 S PEORIA ST 7735 S HERMITAGE 812 S LOOMIS BLVD 7002 S MARSHFIELD AVE 7708 S STEWART AVE 7708 S STEWART AVE 7709 S HERMITAGE AVE 7709 S HERMITAGE AVE 7709 S HERMITAGE AVE 7709 S HERMITAGE AVE 7709 S MARSHFIELD AVE 7708 S MARSHFIELD AVE 7709 S MARSHFIELD A | Owned by City | RS-3 RS-3 RS-3 RS-3 RS-3 RS-3 RS-3 RS-2 RS-2 RS-2 RS-3 RS-3 RS-3 RS-3 RS-3 RS-3 RS-3 RS-3 | 17 WEST ENGLEWOOD 17 WEST ENGLEWOOD 17 WEST ENGLEWOOD 17 WEST ENGLEWOOD 17 CHATHAM 17 GREATER GRAND CROSSING 17 ENGLEWOOD 17 WEST ENGLEWOOD 17 WEST ENGLEWOOD 17 WEST ENGLEWOOD 17 WEST ENGLEWOOD 18 WEST ENGLEWOOD 19 WEST ENGLEWOOD 17 WEST ENGLEWOOD 17 WEST ENGLEWOOD 18 WEST ENGLEWOOD 19 WEST ENGLEWOOD 17 WEST ENGLEWOOD 17 WEST ENGLEWOOD 17 WEST ENGLEWOOD 18 WEST ENGLEWOOD 19 WEST ENGLEWOOD 17 WEST ENGLEWOOD 17 WEST ENGLEWOOD 18 WEST ENGLEWOOD 19 WEST ENGLEWOOD 17 WEST ENGLEWOOD 17 WEST ENGLEWOOD 18 WEST ENGLEWOOD 19 WEST ENGLEWOOD 19 WEST ENGLEWOOD 17 GREATER GRAND CROSSING 19 GREATER GRAND CROSSING 19 GREATER GRAND CROSSING | Partially Verified Partially Verified Unverified | | |
| 20-19-323-039-0000 20-19-426-019-0000 20-19-426-019-0000 20-30-121-048-0000 20-19-422-039-0000 20-20-314-010-0000 20-331-112-002-0000 20-28-311-005-0000 20-29-219-036-0000 20-30-205-047-0000 20-30-205-047-0000 20-30-205-047-0000 20-313-030-0000 20-28-300-012-0000 20-19-430-029-0000 20-19-431-0000 20-28-314-007-0000 20-19-421-0000 20-19-421-0000 20-19-421-0000 20-19-421-0000 20-29-218-0000 20-29-218-0000 20-29-318-018-0000 20-29-318-018-0000 20-29-318-018-0000 20-29-318-018-0000 20-29-318-018-0000 20-29-318-018-0000 20-29-318-018-0000 20-29-318-018-0000 20-29-318-018-0000 20-29-318-018-0000 20-29-318-018-0000 20-29-318-018-0000 20-29-318-018-0000 20-29-318-018-0000 20-29-318-018-0000 20-29-318-018-0000 20-29-318-018-0000 20-29-318-018-0000 20-19-426-036-0000 20-19-426-036-0000 20-19-426-036-0000 20-19-426-036-0000 20-19-426-036-0000 20-19-426-036-0000 20-19-428-038-0000 20-19-428-038-0000 20-19-428-038-0000 20-19-428-038-0000 20-19-428-038-0000 20-19-428-038-0000 20-19-428-038-0000 20-19-428-038-0000 20-19-428-038-0000 20-28-318-024-0000 20-28-318-024-0000 20-28-318-024-0000 20-28-319-012-0000 20-28-319-012-0000 | 7043 S WOLCOTT AVE 7358 S SEELEY AVE 6338 S MARSHFIELD AVE 6827 S THROOP ST 7600 S NORMAL AVE 7302 S MORGAN ST 6756 S RACINE AVE 7314 S PAULINA ST 7145 S WINCHESTER AVE 7145 S PAULINA ST 7158 S WINCHESTER AVE 7151 W 69TH ST 6830 S THROOP ST 7545 S HALSTED ST 7024 S MARSHFIELD AVE 2025 W 70TH ST 7735 S STEWART AVE 1253 W MARQUETTE RD 1842 W 69TH ST 6920 S PAULINA ST 6920 S PAULINA ST 8047 S PARRHEL AVE 1823 W 69TH ST 7406 S PEORIA ST 7406 S PEORIA ST 7458 S FIELDING AVE 7314 S PEORIA ST 1650 W 71ST ST 6812 S LOOMIS BLVD 7028 S MARSHFIELD AVE 7039 S HERMITAGE AVE 7002 S HONORE ST 2012 W 70TH PL 2118 W 69TH ST 7230 S MARSHFIELD AVE 7002 S HONORE ST 2012 W 70TH PL 2118 W 69TH PL 2118 W 69TH PL 2118 W 69TH PL 2112 W 69TH PL 2112 W 69TH PL 2112 W 69TH PL 2112 W 69TH ST 7230 S MARSHFIELD AVE 7002 S MARSHFIELD AVE 7003 S MARSHFIELD AVE 7003 S MARSHFIELD AVE 7003 S MARSHFIELD AVE 7124 W 74TH ST 7230 S MARSHFIELD AVE 7714 S NORMAL AVE 7725 S NORMAL AVE 7725 S NORMAL AVE 7725 S NORMAL AVE | Owned by City | RS-3 RS-3 RS-3 RS-3 RS-3 RS-3 RS-3 RS-3 | 17 WEST ENGLEWOOD 17 WEST ENGLEWOOD 17 WEST ENGLEWOOD 17 WEST ENGLEWOOD 17 CHATHAM 17 GREATER GRAND CROSSING 17 ENGLEWOOD 17 WEST ENGLEWOOD 17 CHATHAM 17 WEST ENGLEWOOD 18 GREATER GRAND CROSSING 17 WEST ENGLEWOOD 19 GREATER GRAND CROSSING 17 WEST ENGLEWOOD 17 GREATER GRAND CROSSING 17 ENGLEWOOD 17 GREATER GRAND CROSSING 17 ENGLEWOOD 17 GREATER GRAND CROSSING 17 WEST ENGLEWOOD 17 GREATER GRAND CROSSING 17 WEST ENGLEWOOD | Partially Verified Partially Verified Unverified | | |
| 20-19-323-039-0000 20-19-426-019-0000 20-19-421-048-0000 20-19-422-039-0000 20-20-314-010-0000 20-28-311-002-0000 20-28-311-002-0000 20-28-311-005-0000 20-30-205-047-0000 20-30-205-047-0000 20-30-205-047-0000 20-31-3030-0000 20-19-420-004-0000 20-19-430-029-0000 20-19-430-029-0000 20-19-430-029-0000 20-19-431-022-0000 20-19-431-022-0000 20-19-431-022-0000 20-19-431-022-0000 20-28-318-011-0000 20-28-318-011-0000 20-29-228-020-0000 20-19-430-038-0000 20-19-430-038-0000 20-19-430-038-0000 20-19-430-038-0000 20-19-430-038-0000 20-19-430-038-0000 20-19-430-038-0000 20-19-431-038-0000 20-19-431-038-0000 20-19-431-038-0000 20-19-431-038-0000 20-19-431-038-0000 20-19-431-038-0000 20-19-431-038-0000 20-19-431-038-0000 20-19-431-038-0000 20-19-431-038-0000 20-19-431-038-0000 20-19-431-038-0000 20-19-431-038-0000 20-19-431-038-0000 20-19-431-038-0000 20-19-431-038-0000 20-19-431-038-0000 20-19-431-038-0000 20-19-338-038-0000 20-19-338-038-0000 20-19-338-038-0000 20-19-338-038-0000 20-19-338-038-0000 20-19-338-038-0000 20-19-338-038-0000 20-19-338-038-0000 20-19-338-038-0000 20-19-338-038-0000 20-19-338-038-0000 20-19-338-038-0000 20-19-338-038-0000 20-19-338-038-0000 20-19-338-038-0000 20-19-338-038-0000 20-19-338-038-0000 20-19-338-038-0000 20-19-338-038-0000 20-19-338-038-0000 20-19-338-038-0000 20-19-338-038-0000 20-19-338-038-0000 20-19-338-038-0000 20-19-338-038-0000 20-19-338-038-0000 20-19-338-038-0000 20-19-338-038-0000 20-19-338-038-0000 20-19-338-038-0000 20-19-338-038-0000 20-19-338-038-0000 20-19-338-038-0000 20-19-338-038-0000 20-19-338-038-0000 20-19-338-038-0000 20-19-338-038-0000 20-19-338-038-0000 20-19-338-038-0000 20-19-338-038-0000 20-19-338-038-0000 20-19-338-038-0000 20-19-338-038-000000 20-29-328-00000000000000000000000000000000000 | 7043 S WOLCOTT AVE 7358 S SEELEY AVE 6338 S MARSHFIELD AVE 6827 S THROOP ST 523 W 80TH ST 7600 S NORMAL AVE 7302 S MORGAN ST 6756 S RACINE AVE 7314 S PAULINA ST 7158 S WINCHESTER AVE 7114 S PAULINA ST 7158 S WINCHESTER AVE 7151 W 69TH ST 6830 S THROOP ST 7545 S HALSTED ST 7024 S MARSHFIELD AVE 2025 W 70TH ST 7735 S STEWART AVE 1223 W MARQUETTE RD 1842 W 69TH ST 6920 S PAULINA ST 6920 S PAULINA ST 7614 S HALSTED ST 76150 W 71ST ST 6944 S PAULINA ST 66312 S LOOMIS BLVD 7028 S MARSHFIELD AVE 7008 S STEWART AVE 7002 S HONORE ST 2011 W 70TH PL 2115 W 69TH ST 7230 S MARSHFIELD AVE 6800 S WINCHESTER AVE 7714 S NORMAL AVE 7422 S PEORIA ST 7751 S NORMAL AVE 7421 S PEORIA ST 7751 S NORMAL AVE 7422 S PEORIA ST 7751 S NORMAL AVE 7426 W 73RD ST 1711 W 69TH ST | Owned by City Ow | RS-3 RS-3 RS-3 RS-3 RS-3 RS-3 RS-3 RS-2 RS-2 RS-3 B1-2 RS-3 RS-3 RS-3 RS-3 RS-3 RS-3 RS-3 RS-3 | 17 WEST ENGLEWOOD 17 CHATHAM 17 GREATER GRAND CROSSING 17 ENGLEWOOD 17 WEST ENGLEWOOD 17 CHATHAM 17 WEST ENGLEWOOD 17 CHATHAM 17 WEST ENGLEWOOD 17 GREATER GRAND CROSSING 17 ENGLEWOOD 17 WEST ENGLEWOOD 17 GREATER GRAND CROSSING 17 ENGLEWOOD 17 GREATER GRAND CROSSING 17 ENGLEWOOD 17 WEST ENGLEWOOD 17 GREATER GRAND CROSSING 17 WEST ENGLEWOOD | Partially Verified Partially Verified Unverified | | |
| 20-19-323-039-0000 20-19-426-019-0000 20-19-426-019-0000 20-30-121-048-0000 20-19-422-039-0000 20-20-314-010-0000 20-331-112-002-0000 20-28-311-005-0000 20-29-219-036-0000 20-30-205-047-0000 20-30-205-047-0000 20-30-205-047-0000 20-313-030-0000 20-28-300-012-0000 20-19-430-029-0000 20-19-431-0000 20-28-314-007-0000 20-19-421-0000 20-19-421-0000 20-19-421-0000 20-19-421-0000 20-29-218-0000 20-29-218-0000 20-29-318-018-0000 20-29-318-018-0000 20-29-318-018-0000 20-29-318-018-0000 20-29-318-018-0000 20-29-318-018-0000 20-29-318-018-0000 20-29-318-018-0000 20-29-318-018-0000 20-29-318-018-0000 20-29-318-018-0000 20-29-318-018-0000 20-29-318-018-0000 20-29-318-018-0000 20-29-318-018-0000 20-29-318-018-0000 20-29-318-018-0000 20-29-318-018-0000 20-19-426-036-0000 20-19-426-036-0000 20-19-426-036-0000 20-19-426-036-0000 20-19-426-036-0000 20-19-426-036-0000 20-19-428-038-0000 20-19-428-038-0000 20-19-428-038-0000 20-19-428-038-0000 20-19-428-038-0000 20-19-428-038-0000 20-19-428-038-0000 20-19-428-038-0000 20-19-428-038-0000 20-28-318-024-0000 20-28-318-024-0000 20-28-318-024-0000 20-28-319-012-0000 20-28-319-012-0000 | 7043 S WOLCOTT AVE 7358 S SEELEY AVE 6338 S MARSHFIELD AVE 6827 S THROOP ST 7600 S NORMAL AVE 7302 S MORGAN ST 6756 S RACINE AVE 7314 S PAULINA ST 7145 S WINCHESTER AVE 7145 S PAULINA ST 7158 S WINCHESTER AVE 7151 W 69TH ST 6830 S THROOP ST 7545 S HALSTED ST 7024 S MARSHFIELD AVE 2025 W 70TH ST 7735 S STEWART AVE 1253 W MARQUETTE RD 1842 W 69TH ST 6920 S PAULINA ST 6920 S PAULINA ST 8047 S PARRHEL AVE 1823 W 69TH ST 7406 S PEORIA ST 7406 S PEORIA ST 7458 S FIELDING AVE 7314 S PEORIA ST 1650 W 71ST ST 6812 S LOOMIS BLVD 7028 S MARSHFIELD AVE 7039 S HERMITAGE AVE 7002 S HONORE ST 2012 W 70TH PL 2118 W 69TH ST 7230 S MARSHFIELD AVE 7002 S HONORE ST 2012 W 70TH PL 2118 W 69TH PL 2118 W 69TH PL 2118 W 69TH PL 2112 W 69TH PL 2112 W 69TH PL 2112 W 69TH PL 2112 W 69TH ST 7230 S MARSHFIELD AVE 7002 S MARSHFIELD AVE 7003 S MARSHFIELD AVE 7003 S MARSHFIELD AVE 7003 S MARSHFIELD AVE 7124 W 74TH ST 7230 S MARSHFIELD AVE 7714 S NORMAL AVE 7725 S NORMAL AVE 7725 S NORMAL AVE 7725 S NORMAL AVE | Owned by City | RS-3 RS-3 RS-3 RS-3 RS-3 RS-3 RS-3 RS-3 | 17 WEST ENGLEWOOD 17 WEST ENGLEWOOD 17 WEST ENGLEWOOD 17 WEST ENGLEWOOD 17 CHATHAM 17 GREATER GRAND CROSSING 17 ENGLEWOOD 17 WEST ENGLEWOOD 17 CHATHAM 17 WEST ENGLEWOOD 18 GREATER GRAND CROSSING 17 WEST ENGLEWOOD 19 GREATER GRAND CROSSING 17 WEST ENGLEWOOD 17 GREATER GRAND CROSSING 17 ENGLEWOOD 17 GREATER GRAND CROSSING 17 ENGLEWOOD 17 GREATER GRAND CROSSING 17 WEST ENGLEWOOD 17 GREATER GRAND CROSSING 17 WEST ENGLEWOOD | Partially Verified Partially Verified Unverified | | |
| 20-19-323-039-0000 20-19-426-019-0000 20-31-010-0000 20-31-010-0000 20-20-314-010-0000 20-28-311-005-0000 20-28-311-005-0000 20-28-311-005-0000 20-28-311-005-0000 20-30-205-047-0000 20-30-200-046-0000 20-19-420-004-0000 20-19-430-029-0000 20-19-336-013-0000 20-28-310-0000 20-19-336-013-0000 20-28-310-0000 20-19-410-042-0000 20-19-410-042-0000 20-19-410-0000 20-19-410-0000 20-19-411-0000 20-19-411-0000 20-19-411-0000 20-19-411-0000 20-19-411-0000 20-19-411-0000 20-19-411-0000 20-19-411-0000 20-19-410-0000 20-19-410-0000 20-19-410-0000 20-19-410-0000 20-19-410-0000 20-19-410-0000 20-19-410-0000 20-19-410-0000 20-19-410-0000 20-19-410-0000 20-19-410-0000 20-19-410-0000 20-19-430-010-0000 20-19-430-010-0000 20-19-430-010-0000 20-19-430-010-0000 20-19-430-010-0000 20-19-430-010-0000 20-19-430-010-0000 20-19-430-010-0000 20-19-430-010-0000 20-19-430-010-0000 20-19-430-010-0000 20-19-430-010-0000 20-19-430-010-0000 20-19-430-010-0000 20-19-430-010-0000 20-19-430-010-0000 20-19-430-010-0000 20-19-430-010-0000 20-19-430-010-0000 20-19-430-010-0000 20-19-430-010-0000 20-19-430-010-0000 20-19-430-010-0000 20-19-430-010-0000 20-19-430-010-0000 20-19-430-010-0000 20-19-430-010-0000 20-19-430-010-0000 20-19-430-010-0000 20-19-430-010-0000 20-19-430-010-0000 20-19-430-010-0000 20-19-430-010-0000 20-19-430-010-0000 20-19-430-010-0000 20-19-430-010-0000 20-19-430-010-0000 20-19-430-010-0000 20-19-430-010-0000 20-19-430-010-0000 20-19-430-010-0000 20-19-430-010-0000 20-19-430-010-0000 20-19-430-010-0000 20-19-430-010-0000 20-19-430-010-0000 20-19-430-010-0000 20-19-430-010-0000 20-19-430-010-0000 20-19-430-010-0000 20-19-430-010-0000 20-19-430-010-0000 20-19-430-010-0000 20-19-430-010-0000 20-19-430-010-0000 20-19-430-010-0000 20-19-430-010-0000 20-19-430-010-0000 20-19-430-010-0000 20-19-430-010-0000 20-19-430-010-0000 20-19-430-010-0000 20-19-430-010-0000 20-19-430-010-0000 20-19-430-010-0000 20-19-430-010-0000 20-19-430-010-0000 | 7043 S WOLCOTT AVE 7358 S SEELEY AVE 6338 S MARSHFIELD AVE 6827 S THROOP ST 7500 S NORMAL AVE 7302 S MORGAN ST 6756 S RACINE AVE 7114 S PAULINA ST 7158 S WINCHESTER AVE 71751 W 697H ST 6830 S THROOP ST 7545 S HALSTED ST 7024 S MARSHFIELD AVE 2025 W 70TH ST 7024 S MARSHFIELD AVE 2025 W 70TH ST 7024 S MARSHFIELD AVE 2025 W 70TH ST 7135 S STEWART AVE 1253 W MARQUETTE RD 1842 W 697H ST 6920 S PAULINA ST 8047 S PARNELL AVE 1823 W 697H ST 1614 S HALSTED ST 1743 W 697H ST 1743 W 697H ST 1650 W 71ST ST 1650 W 71ST ST 6812 S LOOMIS BLVD 7028 S MARSHFIELD AVE 7039 S HERMITAGE AVE 7039 S MARSHFIELD AVE 7115 W 697H ST 1241 W 74TH ST 1230 S MARSHFIELD AVE 7714 S NORMAL AVE 7124 S NORMAL AVE 7125 NORMAL AVE 7126 NORMAL AVE 7121 N 697H ST 1711 W 697H ST 6818 S ELLZABETH ST | Owned by City Ow | RS-3 RS-3 RS-3 RS-3 RS-3 RS-3 RS-3 RS-3 | 17 WEST ENGLEWOOD 17 WEST ENGLEWOOD 17 WEST ENGLEWOOD 17 CHATHAM 17 GREATER GRAND CROSSING 17 ENGLEWOOD 17 WEST ENGLEWOOD 18 WEST ENGLEWOOD 19 WEST ENGLEWOOD 17 WEST ENGLEWOOD 17 WEST ENGLEWOOD 17 WEST ENGLEWOOD 18 WEST ENGLEWOOD 19 WEST ENGLEWOOD 10 WEST ENGLEWOOD 17 WEST ENGLEWOOD 18 WEST ENGLEWOOD 19 WEST ENGLEWOOD 19 WEST ENGLEWOOD 17 CHATHAM 19 WEST ENGLEWOOD 17 GREATER GRAND CROSSING 19 ENGLEWOOD 10 WEST ENGLEWOOD 17 GREATER GRAND CROSSING 17 ENGLEWOOD 17 GREATER GRAND CROSSING 17 WEST ENGLEWOOD | Partially Verified Partially Verified Unverified | | |

| 20-20-326-032-0000 | 7040 S BISHOP ST | Owned by City - | RS-3 | 17 WEST ENGLEWOOD | Unverified | |
|--------------------------------------------------------------------------------------------------------------------------------------------------------------------------------------------------------------------------------------------------------------------------------------------------------------------------------------------------------------------------------------------------------------------------------------------------------------------------------------------------------------------|---------------------------------------------------------------------------------------------------------------------------------------------------------------------------------------------------------------------------------------------------------------------------------------------------------------------------------------------------------------------------------------------------------------------------------------------------------------------------------------------------------|-----------------------------------------------------------------------------------------------------------------------------------------------------------------------------------------------------------------------------------------------------------------------------------------------------------------------------------------------------------------------------------------------------------------------------------------------------------------------------------------------------------------------------------------------------------------------------------------------------------------------------------------|------------------------------------------------------------------------------------------------------------------------------------------------------------------------|----------------------------------------------------------------------------------------------------------------------------------------------------------------------------------------------------------------------------------------------------------------------------------------------------------------------------------------------------------------------------------------------------------------------------------------------------------------------------------------------------------|------------------------------------------------------------------------------------------------------------------------------------------------------------------------------------------------------------------------------------------------------------------------------------------------------------------------------------------------------------------------------------------------------------------------------------------------------------------------------------------------------|-------------------------|
| 20-20-315-001-0000 | 6801 S ELIZABETH ST | Owned by City - | RS-3 | 17 WEST ENGLEWOOD | Unverified | |
| 20-19-421-007-0000 | 1709 W 69TH ST | Owned by City - | RS-3 | 17 WEST ENGLEWOOD | Unverified | |
| 20-28-318-014-0000 | 7729 S FIELDING AVE | Owned by City - | RT-4 | 17 GREATER GRAND CROSSING | Partially Verified | |
| 20-33-112-038-0000 | 504 W 81ST ST | Owned by City - | RS-3 | 17 CHATHAM | Partially Verified | |
| 20-19-419-003-0000 | 1819 W 69TH ST | Owned by city | RS-3 | 17 WEST ENGLEWOOD | Unverified | - |
| 20-29-123-028-0000 | 1302 W 73RD PL | Owned by City - | RS-2 | 17 WEST ENGLEWOOD | Unverified | - |
| 20-19-421-031-0000 | 6922 S PAULINA ST | Owned by City - | RS-3 | 17 WEST ENGLEWOOD | Partially Verified | |
| 20-28-318-034-0000 | 528 W 78TH ST | Owned by City - | RT-4 | 17 GREATER GRAND CROSSING | Partially Verified | |
| 20-28-414-022-0000 | 7736 S VINCENNES AVE | Owned by City - | C1-2 | 17 GREATER GRAND CROSSING | Unverified | = = |
| 20-19-422-030-0000 | 6920 S MARSHFIELD AVE | Owned by City - | RS-3 | 17 WEST ENGLEWOOD | Unverified | |
| 20-20-310-030-0000 | 6830 S BISHOP ST | Owned by City - | RS-3 | 17 WEST ENGLEWOOD | Unverified | = = |
| 20-19-430-030-0000 | 7024 S MARSHFIELD AVE | Owned by City - | RS-3 | 17 WEST ENGLEWOOD | Unverified | |
| 20-30-200-003-0000 | 1951 W 71ST ST | Owned by City - | RS-2 | 17 WEST ENGLEWOOD | Partially Verified | |
| 20-29-415-025-0000 | 7628 S HALSTED ST | Owned by City - | B1-2 | 17 AUBURN GRESHAM | Partially Verified | = = |
| 20-20-304-040-0000 | 6746 S ADA ST | Owned by City - | RS-3 | 17 WEST ENGLEWOOD | Unverified | = = |
| 20-29-222-027-0000 | 7310 S GREEN ST | Owned by City - | RS-3 | 17 ENGLEWOOD | Partially Verified | |
| 20-33-106-020-0000 | 416 W 79TH PL | Owned by City - | RS-3 | 17 CHATHAM | Unverified | |
| 20-19-419-001-0000 | 1825 W 69TH ST | Owned by City - | RS-3 | 17 WEST ENGLEWOOD | Unverified | - |
| 20-19-420-008-0000 | 1739 W 69TH ST | Owned by City - | RS-3 | 17 WEST ENGLEWOOD | Unverified | _ |
| 20-19-422-038-0000 | 6936 S MARSHFIELD AVE | Owned by City - | RS-3 | 17 WEST ENGLEWOOD | Partially Verified | _ |
| 20-29-218-025-0000 | 7300 S CARPENTER ST | Owned by City - | RS-3 | 17 ENGLEWOOD | Partially Verified | _ |
| 20-33-112-046-0000 | 513 W 80TH ST | Owned by City - | RS-3 | 17 CHATHAM | Unverified | _ |
| 20-19-412-044-0000 | 1734 W 69TH ST | Owned by City - | RS-3 | 17 WEST ENGLEWOOD | Unverified | _ |
| 20-19-420-005-0000 | 1745 W 69TH ST | Owned by City - | RS-3 | 17 WEST ENGLEWOOD | Unverified | |
| 20-19-412-041-0000 | 1740 W 69TH ST | Owned by City - | RS-3 | 17 WEST ENGLEWOOD | | |
| | | | | | Partially Verified | - |
| 20-19-425-028-0000 | 7012 S WOLCOTT AVE | Owned by City - | RS-3 | 17 WEST ENGLEWOOD | Partially Verified | - |
| 20-19-413-043-0000 | 1706 W 69TH ST | Owned by City - | RS-3 | 17 WEST ENGLEWOOD | Partially Verified | |
| 20-19-412-019-0000 | 6800 S HERMITAGE AVE | Owned by City - | RS-3 | 17 WEST ENGLEWOOD | Unverified | |
| 20-19-408-042-0000 | 1934 W 69TH ST | Owned by City - | RS-3 | 17 WEST ENGLEWOOD | Unverified | |
| 20-29-126-011-0000 | 1447 W 73RD PL | Owned by City - | RS-2 | 17 WEST ENGLEWOOD | Partially Verified | |
| 20-28-332-023-0000 | 7832 S STEWART AVE | Owned by City - | RT-4 | 17 GREATER GRAND CROSSING | Partially Verified | = = |
| 20-29-219-045-0000 | 7324 S MORGAN ST | Owned by City - | RS-3 | 17 ENGLEWOOD | Unverified | |
| 20-19-412-040-0000 | 1738 W 69TH ST | Owned by City - | RS-3 | 17 WEST ENGLEWOOD | Partially Verified | |
| 20-19-415-039-0000 | 6842 S ASHLAND AVE | Owned by City - | B3-2 | 17 WEST ENGLEWOOD | Partially Verified | |
| 20-28-320-005-0000 | 7715 S EGGLESTON AVE | Owned by City - | RT-4 | 17 GREATER GRAND CROSSING | Unverified | = = |
| 20-19-418-006-0000 | 1845 W 69TH ST | Owned by City - | RS-3 | 17 WEST ENGLEWOOD | Unverified | = = |
| 20-19-422-011-0000 | 6911 S PAULINA ST | Owned by City - | RS-3 | 17 WEST ENGLEWOOD | Unverified | |
| 20-29-420-019-0000 | 7714 S SANGAMON ST | Owned by City - | RS-3 | 17 AUBURN GRESHAM | Partially Verified | - |
| 20-19-416-005-0000 | 6921 S DAMEN AVE | Owned by City - | RS-3 | 17 WEST ENGLEWOOD | Unverified | _ |
| 20-20-310-021-0000 | 6806 S BISHOP ST | Owned by City - | RS-3 | 17 WEST ENGLEWOOD | Unverified | _ |
| 20-19-323-041-0000 | 6948 S BELL AVE | Owned by City - | RS-2 | 17 CHICAGO LAWN | Unverified | _ |
| 20-19-421-010-0000 | 1701 W 69TH ST | Owned by City - | RS-3 | 17 WEST ENGLEWOOD | Unverified | _ |
| 20-19-420-009-0000 | 1735 W 69TH ST | Owned by City - | RS-3 | 17 WEST ENGLEWOOD | Unverified | |
| 20-19-420-007-0000 | 1741 W 69TH ST | Owned by City - | RS-3 | 17 WEST ENGLEWOOD | Unverified | |
| | 516 W 81ST ST | | RS-3 | 17 CHATHAM | | |
| 20-33-112-044-0000 | | Owned by City - | | | Partially Verified | - |
| 20-19-421-017-0000 | 6933 S HERMITAGE AVE | Owned by City - | RS-3 | 17 WEST ENGLEWOOD | Partially Verified | |
| 20-19-414-034-0000 | 6844 S MARSHFIELD AVE | Owned by City - | RS-3 | 17 WEST ENGLEWOOD | Unverified | |
| 20-19-421-009-0000 | 1705 W 69TH ST | Owned by City - | RS-3 | 17 WEST ENGLEWOOD | Unverified | |
| 20-19-422-029-0000 | 6918 S MARSHFIELD AVE | Owned by City - | RS-3 | 17 WEST ENGLEWOOD | Unverified | |
| 20-20-315-016-0000 | 6841 S ELIZABETH ST | Owned by City - | RS-3 | 17 WEST ENGLEWOOD | Unverified | |
| 20-30-206-027-0000 | 7116 S MARSHFIELD AVE | Owned by City - | RS-2 | 17 WEST ENGLEWOOD | Unverified | = = |
| 19-25-214-029-0000 | 7228 S ARTESIAN AVE | Owned by City - | RS-3 | 18 CHICAGO LAWN | Unverified | |
| 19-36-227-047-0000 | 2540 W 82ND PL | Owned by City - | RS-2 | 18 ASHBURN | Unverified | |
| 19-25-205-004-0000 | 2517 W 71ST ST | Owned by City - | B3-1 | 18 CHICAGO LAWN | Unverified | |
| 20-31-318-001-0000 | 8500 S HOYNE AVE | Owned by City - | RS-2 | 18 AUBURN GRESHAM | Unverified | |
| 20-30-101-019-0000 | 7135 S CLAREMONT AVE | Owned by City - | RS-2 | 18 CHICAGO LAWN | Unverified | = = |
| 19-36-223-033-0000 | 8130 S WESTERN AVE | Owned by City - | B1-1 | 18 ASHBURN | Unverified | = = |
| 19-35-206-027-0000 | 3245 W COLUMBUS AVE | Owned by City - | M1-1 | 18 ASHBURN | Partially Verified | 6/23/1959 - |
| 19-25-206-033-0000 | 7134 S ARTESIAN AVE | Owned by City - | RS-3 | 18 CHICAGO LAWN | Verified | 10/31/2016 - |
| 19-36-223-039-0000 | 8146 S WESTERN AVE | Owned by City - | B1-1 | 18 ASHBURN | Unverified | - |
| 19-35-206-026-0000 | 3253 W COLUMBUS AVE | Owned by City - | M1-1 | 18 ASHBURN | Unverified | |
| 20-30-300-003-0000 | 7520 S CLAREMONT AVE | Owned by City Y | PMD13 | 18 ASHBURN | Partially Verified | - |
| 20-30-102-013-0000 | 7121 S OAKLEY AVE | Owned by City - | RS-2 | 18 CHICAGO LAWN | Unverified | _ |
| 20-30-314-002-0000 | 2151 W 78TH ST | Owned by City - | RS-2 | 18 AUBURN GRESHAM | Unverified | _ |
| 20-31-120-008-0000 | 8124 S HOYNE AVE | Owned by City - | M1-1 | 18 AUBURN GRESHAM | Unverified | _ |
| 19-25-206-037-0000 | 7146 S ARTESIAN AVE | Owned by City - | RS-3 | 18 CHICAGO LAWN | Unverified | _ |
| 19-34-303-001-0000 | 4447 W 84TH ST | Owned by City - | RS-2 | 18 ASHBURN | Unverified | |
| 19-35-128-036-0000 | 3620 W 83RD ST | Owned by City - | M1-1 | 18 ASHBURN | Unverified | |
| 19-35-312-011-0000 | 3746 W 84TH PL | Owned by City - | RS-2 | 18 ASHBURN | Unverified | |
| 19-36-101-045-0000 | 7911 S TROY ST | Owned by City - | RS-3 | 18 ASHBURN | Unverified | |
| 19-35-313-009-0000 | 8408 S LAWNDALE AVE | Owned by City - | RS-2 | 18 ASHBURN | Unverified | _ |
| 19-34-301-006-0000 | 4446 W 84TH ST | Owned by City - | RS-2 | 18 ASHBURN | | |
| 19-25-320-010-0000 | 2949 W 77TH ST | Owned by City - | RS-2 | 18 ASHBURN | Unverified | |
| 19-35-128-035-0000 | 3622 W 83RD ST | Owned by City - | RS-2 | 18 ASHBURN | Unverified | _ |
| 19-35-312-012-0000 | | , -, -, | | | | _ |
| | | Owned by City - | RS-2 | | | |
| | 3746 W 84TH PL | Owned by City - | RS-2 RS-1 | 18 ASHBURN | Unverified Unverified | |
| 25-06-501-003-0000 | 3746 W 84TH PL 9415 S CHARLES ST | Owned by City - | RS-1 | 18 ASHBURN 19 BEVERLY | Unverified | |
| 25-06-501-003-0000 25-18-419-009-0000 | 3746 W 84TH PL 9415 S CHARLES ST 11059 S HOMEWOOD AVE | Owned by City - Owned by City - | RS-1 B3-2 | 18 ASHBURN 19 BEVERLY 19 MORGAN PARK | Unverified Unverified | - |
| 25-06-501-003-0000 25-18-419-009-0000 25-19-202-013-0000 | 3746 W 84TH PL 9415 S CHARLES ST 11059 S HOMEWOOD AVE 11226 S VINCENNES AVE | Owned by City - Owned by City - Owned by City - | RS-1 B3-2 B3-1 | 18 ASHBURN 19 BEVERLY 19 MORGAN PARK 19 MORGAN PARK | Unverified Unverified Partially Verified | |
| 25-06-501-003-0000 25-18-419-009-0000 25-19-202-013-0000 25-19-202-011-0000 | 3746 W 84TH PL 9415 S CHARLES ST 11059 S HOMEWOOD AVE 11226 S VINCENNES AVE 11222 S VINCENNES AVE | Owned by City - Owned by City - Owned by City - Owned by City - | RS-1 B3-2 B3-1 B3-1 | 18 ASHBURN 19 BEVERLY 19 MORGAN PARK 19 MORGAN PARK 19 MORGAN PARK | Unverified Unverified Partially Verified Partially Verified | - - - |
| 25-06-501-003-0000 25-18-419-009-0000 25-19-202-013-0000 25-19-202-011-0000 25-19-202-008-0000 | 3746 W 84TH PL 9415 S CHARLES ST 11059 S HOMEWOOD AVE 11226 S VINCENNES AVE 11222 S VINCENNES AVE 11216 S VINCENNES AVE | Owned by City - | RS-1 B3-2 B3-1 B3-1 B3-1 | 18 ASHBURN 19 BEVERLY 19 MORGAN PARK 19 MORGAN PARK 19 MORGAN PARK 19 MORGAN PARK | Unverified Unverified Partially Verified Partially Verified Partially Verified | - - - - |
| 25-06-501-003-0000 25-18-419-009-0000 25-19-202-013-0000 25-19-202-011-0000 25-19-202-008-0000 25-19-202-014-0000 | 3746 W 84TH PL 9415 S CHARLES ST 11059 S HOMEWOOD AVE 11226 S VINCENNES AVE 11222 S VINCENNES AVE 11216 S VINCENNES AVE 11228 S VINCENNES AVE | Owned by City - | RS-1 B3-2 B3-1 B3-1 B3-1 RS-3 | 18 ASHBURN 19 BEVERLY 19 MORGAN PARK 19 MORGAN PARK 19 MORGAN PARK 19 MORGAN PARK 19 MORGAN PARK | Unverified Unverified Partially Verified Partially Verified Partially Verified Partially Verified | |
| 25-06-501-003-0000 25-18-419-009-0000 25-19-202-013-0000 25-19-202-011-0000 25-19-202-008-0000 25-19-202-014-0000 25-17-316-002-0000 | 3746 W 84TH PL 9415 S CHARLES ST 11059 S HOMEWOOD AVE 11226 S VINCENNES AVE 11222 S VINCENNES AVE 11216 S VINCENNES AVE 11218 S VINCENNES AVE 10900 S VINCENNES AVE | Owned by City - | RS-1 B3-2 B3-1 B3-1 B3-1 RS-3 PD 433 | 18 ASHBURN 19 BEVERLY 19 MORGAN PARK | Unverified Unverified Partially Verified Partially Verified Partially Verified Partially Verified Partially Verified | |
| 25-06-501-003-0000 25-18-419-009-0000 25-19-202-013-0000 25-19-202-011-0000 25-19-202-008-0000 25-19-202-014-0000 25-17-316-002-0000 25-17-316-002-0000 | 3746 W 84TH PL 9415 S CHARLES ST 11059 S HOMEWOOD AVE 11226 S VINCENNES AVE 11222 S VINCENNES AVE 11216 S VINCENNES AVE 11228 S VINCENNES AVE 11228 S VINCENNES AVE 11220 S CHURCH ST | Owned by City - | RS-1 B3-2 B3-1 B3-1 B3-1 RS-3 PD 433 RS-2 | 18 ASHBURN 19 BEVERLY 19 MORGAN PARK | Unverified Unverified Partially Verified Partially Verified Partially Verified Partially Verified Partially Verified Partially Verified | |
| 25-06-501-003-0000 25-18-419-009-0000 25-19-202-013-0000 25-19-202-011-0000 25-19-202-008-0000 25-19-202-014-0000 25-17-316-002-0000 25-19-210-021-0000 25-18-318-017-0000 | 3746 W 84TH PL 9415 S CHARLES ST 11059 S HOMEWOOD AVE 11226 S VINCENNES AVE 11222 S VINCENNES AVE 11226 S VINCENNES AVE 11228 S VINCENNES AVE 10900 S VINCENNES AVE 11220 S CHURCH ST 2150 W 110TH PL | Owned by City | RS-1 B3-2 B3-1 B3-1 B3-1 RS-3 PD 433 RS-2 RS-1 | 18 ASHBURN 19 BEVERLY 19 MORGAN PARK | Unverified Unverified Partially Verified | |
| 25-06-501-003-0000 25-18-419-009-0000 25-19-202-013-0000 25-19-202-011-0000 25-19-202-008-0000 25-19-202-014-0000 25-17-316-002-0000 25-19-210-021-0000 25-18-318-017-0000 25-06-422-011-0000 | 3746 W 84TH PL 9415 S CHARLES ST 11059 S HOMEWOOD AVE 11226 S VINCENNES AVE 11222 S VINCENNES AVE 11216 S VINCENNES AVE 11228 S VINCENNES AVE 10900 S VINCENNES AVE 11220 S CHURCH ST 2150 W 110TH PL 9457 S WINCHESTER AVE | Owned by City | RS-1 B3-2 B3-1 B3-1 B3-1 RS-3 PD 433 RS-2 RS-1 B1-1 | 18 ASHBURN 19 BEVERLY 19 MORGAN PARK | Unverified Unverified Partially Verified Unverified Unverified | |
| 25-06-501-003-0000 25-18-419-009-0000 25-19-202-013-0000 25-19-202-011-0000 25-19-202-008-0000 25-19-202-014-0000 25-19-210-0010 25-19-316-002-0000 25-19-318-017-0000 25-19-318-017-0000 25-19-202-011-0000 | 3746 W 84TH PL 9415 S CHARLES ST 11059 S HOMEWOOD AVE 11226 S VINCENNES AVE 11222 S VINCENNES AVE 11228 S VINCENNES AVE 11228 S VINCENNES AVE 11290 S VINCENNES AVE 12900 S VINCENNES AVE 12120 S CHURCH ST 2150 W 110TH PL 9457 S WINCHESTER AVE 11220 S CINCENNES AVE | Owned by City | RS-1 B3-2 B3-1 B3-1 B3-1 RS-3 PD 433 RS-2 RS-1 B1-1 B3-1 | 18 ASHBURN 19 BEVERLY 19 MORGAN PARK 19 BEVERLY 19 BEVERLY 19 MORGAN PARK | Unverified Unverified Partially Verified | |
| 25-06-501-003-0000 25-18-419-009-0000 25-19-202-013-0000 25-19-202-011-0000 25-19-202-008-0000 25-19-202-014-0000 25-17-316-002-0000 25-19-210-021-0000 25-18-318-017-0000 25-06-422-011-0000 25-19-316-001-0000 25-17-316-001-0000 | 3746 W 84TH PL 9415 S CHARLES ST 11059 S HOMEWOOD AVE 11226 S VINCENNES AVE 11222 S VINCENNES AVE 11226 S VINCENNES AVE 11228 S VINCENNES AVE 11220 S CHURCH ST 2150 W 110TH PL 9457 S WINCHESTER AVE 11220 S VINCENNES AVE | Owned by City | RS-1 B3-2 B3-1 B3-1 B3-1 RS-3 PD 433 RS-2 RS-1 B1-1 B3-1 RS-2 | 18 ASHBURN 19 BEVERLY 19 MORGAN PARK 19 BORGAN PARK 19 BEVERLY 19 MORGAN PARK 19 MORGAN PARK 19 MORGAN PARK | Unverified Unverified Partially Verified Unverified Unverified Unverified Unverified Unverified | |
| 25-06-501-003-0000 25-18-419-009-0000 25-19-202-0113-0000 25-19-202-011-0000 25-19-202-008-0000 25-19-202-014-0000 25-17-316-002-0000 25-19-210-021-0000 25-18-318-810-17-0000 25-19-202-010-0000 25-17-316-001-0000 25-17-316-001-0000 25-17-316-001-0000 | 3746 W 84TH PL 9415 S CHARLES ST 11059 S HOMEWOOD AVE 11226 S VINCENNES AVE 11226 S VINCENNES AVE 11216 S VINCENNES AVE 11216 S VINCENNES AVE 11200 S VINCENNES AVE 11200 S CHURCH ST 2150 W 110TH PL 9457 S WINCHESTER AVE 11220 S VINCENNES AVE 11250 S VINCENNES AVE 11251 W 109TH ST 10553 S CHURCH ST | Owned by City | RS-1 B3-2 B3-1 B3-1 B3-1 RS-3 PD 433 RS-2 RS-1 B1-1 B3-1 RS-2 RS-2 | 18 ASHBURN 19 BEVERLY 19 MORGAN PARK 19 BEVERLY 19 MORGAN PARK 19 BEVERLY 19 MORGAN PARK 19 BEVERLY | Unverified Unverified Partially Verified Unverified Partially Verified Unverified Partially Verified Partially Verified | |
| 25-06-501-003-0000 25-18-419-009-0000 25-19-202-013-0000 25-19-202-011-0000 25-19-202-008-0000 25-19-202-014-0000 25-19-216-0020 25-19-210-0010 25-19-210-0010 25-19-210-0000 25-19-316-001-0000 25-19-316-001-0000 25-19-316-001-0000 25-19-316-001-0000 25-19-209-026-0000 | 3746 W 84TH PL 9415 S CHARLES ST 11059 S HOMEWOOD AVE 11226 S VINCENNES AVE 11222 S VINCENNES AVE 11228 S VINCENNES AVE 11228 S VINCENNES AVE 11290 S VINCENNES AVE 12900 S VINCENNES AVE 12900 S VINCENNES AVE 12900 S VINCENNES AVE 12150 W 110TH PL 9457 S WINCHESTER AVE 11520 S VINCENNES AVE 1551 W 109TH ST 10533 S CHURCH ST 11228 S HERMOSA AVE | Owned by City | RS-1 B3-2 B3-1 B3-1 RS-3 PD 433 RS-2 RS-1 B1-1 B3-1 RS-2 RS-2 RS-2 | 18 ASHBURN 19 BEVERLY 19 MORGAN PARK 19 BEVERLY 19 MORGAN PARK 19 BORGAN PARK | Unverified Unverified Partially Verified Unverified Partially Verified Unverified Partially Verified Unverified Unverified | |
| 25-06-501-003-0000 25-18-419-009-0000 25-19-202-013-0000 25-19-202-011-0000 25-19-202-008-0000 25-19-202-014-0000 25-17-316-002-0000 25-19-210-021-0000 25-19-210-021-0000 25-19-210-0010000 25-19-316-001-0000 25-17-316-001-0000 25-17-316-001-0000 25-17-316-001-0000 25-17-316-001-0000 25-119-209-026-0000 20-14-311-036-0000 | 3746 W 84TH PL 9415 S CHARLES ST 11059 S HOMEWOOD AVE 11226 S VINCENNES AVE 11222 S VINCENNES AVE 11226 S VINCENNES AVE 11228 S VINCENNES AVE 10900 S VINCENNES AVE 1220 S CHURCH ST 2150 W 110TH PL 9457 S WINCHESTER AVE 1220 S VINCENNES AVE 1551 W 109TH ST 10553 S CHURCH ST 11228 S HERMOSA AVE 11228 S HERMOSA AVE 1126 E 62ND ST | Owned by City | RS-1 B3-2 B3-1 B3-1 RS-3 PD 433 RS-2 RS-1 B1-1 B3-1 RS-2 RS-2 RS-2 | 18 ASHBURN 19 BEVERLY 19 MORGAN PARK 19 BEVERLY 19 MORGAN PARK 10 MORGAN PARK | Unverified Unverified Partially Verified Unverified Unverified Partially Verified Unverified Unverified Unverified Unverified Unverified Unverified | |
| 25-06-501-003-0000 25-18-419-009-0000 25-19-202-013-0000 25-19-202-011-0000 25-19-202-008-0000 25-19-202-014-0000 25-17-316-002-0000 25-19-210-021-0000 25-19-210-010-0000 25-19-202-010-0000 25-19-202-010-0000 25-17-316-001-0000 25-17-316-001-0000 25-17-316-001-0000 25-17-316-001-0000 25-17-316-001-0000 25-17-316-001-0000 25-17-316-001-0000 25-17-316-00000 20-14-417-021-0000 | 3746 W 84TH PL 9415 S CHARLES ST 11059 S HOMEWOOD AVE 11226 S VINCENNES AVE 11222 S VINCENNES AVE 11216 S VINCENNES AVE 11218 S VINCENNES AVE 10900 S VINCENNES AVE 11220 S CHURCH ST 2150 W 110TH PL 9457 S WINCHESTER AVE 11220 S VINCENNES AVE 11220 S CHURCH ST 11228 S HERMOSA AVE 1126 E 6200 S T 6136 S KIMBARK AVE | Owned by City | RS-1 B3-2 B3-1 B3-1 RS-3 PD 433 RS-2 RS-1 B1-1 B3-1 RS-2 RS-2 RS-2 RS-2 RS-2 | 18 ASHBURN 19 BEVERLY 19 MORGAN PARK 19 BEVERLY 19 MORGAN PARK 19 BEVERLY 19 MORGAN PARK 19 BEVERLY 20 MORGAN PARK 21 BEVERLY 22 MORGAN PARK 23 BEVERLY 24 MORGAN PARK 25 WOODLAWN 26 WOODLAWN | Unverified Unverified Partially Verified Unverified Unverified Partially Verified Unverified | |
| 25-06-501-003-0000 25-18-419-009-0000 25-19-202-013-0000 25-19-202-011-0000 25-19-202-008-0000 25-19-202-014-0000 25-19-316-002-0000 25-19-316-002-0000 25-19-210-021-0000 25-19-202-011-0000 25-19-202-010-0000 25-17-316-001-0000 25-17-316-001-0000 25-17-131-049-0000 25-19-209-026-0000 20-14-311-036-00000 20-14-311-036-00000 20-15-312-011-00000 | 3746 W 84TH PL 9415 S CHARLES ST 11059 S HOMEWOOD AVE 11226 S VINCENNES AVE 11222 S VINCENNES AVE 11226 S VINCENNES AVE 11228 S VINCENNES AVE 10900 S VINCENNES AVE 1220 S CHURCH ST 2150 W 110TH PL 9457 S WINCHESTER AVE 1220 S VINCENNES AVE 1551 W 109TH ST 10553 S CHURCH ST 11228 S HERMOSA AVE 11228 S HERMOSA AVE 1126 E 62ND ST | Owned by City | RS-1 B3-2 B3-1 B3-1 RS-3 PD 433 RS-2 RS-1 B1-1 B3-1 RS-2 RS-2 RS-2 RS-2 RM-5 RM-5 | 18 ASHBURN 19 BEVERLY 19 MORGAN PARK 19 BEVERLY 19 MORGAN PARK 19 BEVERLY 19 MORGAN PARK 19 BEVERLY 19 MORGAN PARK 20 WOODLAWN 20 WOODLAWN 20 WASHINGTON PARK | Unverified Unverified Partially Verified Unverified Partially Verified Unverified Unverified Unverified Unverified Unverified Unverified Unverified Unverified | |
| 25-06-501-003-0000 25-18-419-009-0000 25-19-202-013-0000 25-19-202-011-0000 25-19-202-008-0000 25-19-202-014-0000 25-17-316-002-0000 25-19-210-021-0000 25-19-210-010-0000 25-19-202-010-0000 25-19-202-010-0000 25-17-316-001-0000 25-17-316-001-0000 25-17-316-001-0000 25-17-316-001-0000 25-17-316-001-0000 25-17-316-001-0000 25-17-316-001-0000 25-17-316-00000 20-14-417-021-0000 | 3746 W 84TH PL 9415 S CHARLES ST 11059 S HOMEWOOD AVE 11226 S VINCENNES AVE 11222 S VINCENNES AVE 11216 S VINCENNES AVE 11218 S VINCENNES AVE 10900 S VINCENNES AVE 11220 S CHURCH ST 2150 W 110TH PL 9457 S WINCHESTER AVE 11220 S VINCENNES AVE 11220 S CHURCH ST 11228 S HERMOSA AVE 1126 E 6200 S T 6136 S KIMBARK AVE | Owned by City | RS-1 B3-2 B3-1 B3-1 RS-3 PD 433 RS-2 RS-1 B1-1 B3-1 RS-2 RS-2 RS-2 RS-2 RS-2 | 18 ASHBURN 19 BEVERLY 19 MORGAN PARK 19 BEVERLY 19 MORGAN PARK 19 BEVERLY 19 MORGAN PARK 19 BEVERLY 20 MORGAN PARK 21 BEVERLY 22 MORGAN PARK 23 BEVERLY 24 MORGAN PARK 25 WOODLAWN 26 WOODLAWN | Unverified Unverified Partially Verified Unverified Unverified Partially Verified Unverified | |
| 25-06-501-003-0000 25-18-419-009-0000 25-19-202-013-0000 25-19-202-011-0000 25-19-202-008-0000 25-19-202-014-0000 25-19-316-002-0000 25-19-316-002-0000 25-19-210-021-0000 25-19-202-011-0000 25-19-202-010-0000 25-17-316-001-0000 25-17-316-001-0000 25-17-131-049-0000 25-19-209-026-0000 20-14-311-036-00000 20-14-311-036-00000 20-15-312-011-00000 | 3746 W 84TH PL 9415 S CHARLES ST 11059 S HOMEWOOD AVE 11226 S VINCENNES AVE 11222 S VINCENNES AVE 11226 S VINCENNES AVE 11216 S VINCENNES AVE 11208 S VINCENNES AVE 10900 S VINCENNES AVE 10900 S VINCENNES AVE 1220 S CHURCH ST 2150 W 110TH PL 9457 S WINCHESTER AVE 11220 S VINCENNES AVE 1551 W 109TH ST 10553 S CHURCH ST 11228 S HERMOSA AVE 1126 E 62ND ST 1136 S KIMBARK AVE 6205 S STATE ST | Owned by City | RS-1 B3-2 B3-1 B3-1 RS-3 PD 433 RS-2 RS-1 B1-1 B3-1 RS-2 RS-2 RS-2 RS-2 RM-5 RM-5 | 18 ASHBURN 19 BEVERLY 19 MORGAN PARK 19 BEVERLY 19 MORGAN PARK 19 BEVERLY 19 MORGAN PARK 19 BEVERLY 19 MORGAN PARK 20 WOODLAWN 20 WOODLAWN 20 WASHINGTON PARK | Unverified Unverified Partially Verified Unverified Partially Verified Unverified Unverified Unverified Unverified Unverified Unverified Unverified Unverified | |
| 25-06-501-003-0000 25-18-419-009-0000 25-19-202-013-0000 25-19-202-011-0000 25-19-202-008-0000 25-19-202-014-0000 25-19-210-021-0000 25-19-210-021-0000 25-19-210-021-0000 25-19-210-0000 25-19-316-001-0000 25-17-316-001-0000 25-17-316-001-0000 25-17-313-049-0000 25-19-209-026-0000 20-14-311-036-0000 20-15-312-009-0000 | 3746 W 84TH PL 9415 S CHARLES ST 11059 S HOMEWOOD AVE 11226 S VINCENNES AVE 11222 S VINCENNES AVE 11228 S VINCENNES AVE 11228 S VINCENNES AVE 11290 S VINCENNES AVE 11290 S VINCENNES AVE 1220 S CHURCH ST 2150 W 110TH PL 9457 S WINCHESTER AVE 11220 S VINCENNES AVE 1551 W 109TH ST 10553 S CHURCH ST 11228 S HERMOSA AVE 1126 E 62ND ST 6136 S KIMBARK AVE 620S S STATE ST 6152 S STATE ST | Owned by City | RS-1 B3-2 B3-1 B3-1 B3-1 RS-3 RS-2 RS-1 B1-1 RS-2 RS-2 RS-2 RM-5 RM-5 RM-5 RM-5 RM-5 RM-5 RM-5 RM-5 | 18 ASHBURN 19 BEVERLY 19 MORGAN PARK 19 BEVERLY 19 MORGAN PARK 19 BEVERLY 19 MORGAN PARK 20 WOODLAWN 20 WASHINGTON PARK 20 GREATER GRAND CROSSING | Unverified Unverified Partially Verified Unverified Partially Verified Unverified | 1/18/2005 - |
| 25-06-501-003-0000 25-18-419-009-0000 25-19-202-0113-0000 25-19-202-011-0000 25-19-202-008-0000 25-19-202-014-0000 25-19-202-014-0000 25-17-316-002-0000 25-19-210-021-0000 25-19-202-010-0000 25-19-202-010-0000 25-17-316-001-0000 25-17-316-001-0000 25-17-316-010-0000 25-17-313-049-0000 25-19-209-026-00000 20-14-312-011-00000 20-15-312-011-00000 20-15-312-011-00000 20-15-312-011-0000000000000000000000000000000 | 3746 W 84TH PL 9415 S CHARLES ST 11059 S HOMEWOOD AVE 11226 S VINCENNES AVE 11222 S VINCENNES AVE 11216 S VINCENNES AVE 11218 S VINCENNES AVE 10900 S VINCENNES AVE 10900 S VINCENNES AVE 11220 S CHURCH ST 2150 W 110TH PL 9457 S WINCHESTER AVE 11220 S VINCENNES AVE 11220 S VINCENNES AVE 11220 S VINCENNES AVE 11220 S VINCENS AVE 11220 S VINCENNES AVE 11220 S VINCENNES AVE 11218 S HERMOSA AVE 11226 E GEND ST 6136 S KIMBARK AVE 6205 S STATE ST 61512 S STATE ST 805 W 63RD ST | Owned by City | RS-1 B3-2 B3-1 B3-1 B3-1 RS-3 PD 433 RS-2 RS-1 B1-1 B3-1 RS-2 RS-2 RS-2 RM-5 M1-2 M1-2 | 18 ASHBURN 19 BEVERLY 19 MORGAN PARK 10 WOODLAWN 10 WOODLAWN 10 WOODLAWN 10 WASHINGTON PARK 10 GREATER GRAND CROSSING 10 EVELEWOOD | Unverified Unverified Partially Verified Unverified Verified Verified | 1/18/2005 - |
| 25-06-501-003-0000 25-18-419-009-0000 25-19-202-013-0000 25-19-202-011-0000 25-19-202-008-0000 25-19-202-014-0000 25-19-210-021-0000 25-19-210-021-0000 25-18-318-017-0000 25-08-318-017-0000 25-19-202-010-0000 25-17-316-001-0000 25-17-316-001-0000 25-17-316-001-0000 25-17-316-001-0000 20-13-312-001-0000 20-13-312-001-0000 20-15-312-001-0000 20-15-312-001-0000 20-15-312-001-0000 20-15-312-001-0000 20-16-302-0017-0000 | 3746 W 84TH PL 9415 S CHARLES ST 11059 S HOMEWOOD AVE 11226 S VINCENNES AVE 11222 S VINCENNES AVE 11226 S VINCENNES AVE 11216 S VINCENNES AVE 11228 S VINCENNES AVE 11220 S CHURCH ST 2150 W 110TH PL 9457 S WINCHESTER AVE 11220 S CHURCH ST 11220 S CHURCH ST 11220 S CHURCH ST 11220 S CHURCH ST 10553 S CHURCH ST 11286 S ERBMOSA AVE 1126 E 62ND ST 6136 S KIMBARK AVE 6205 S STATE ST 6152 S STATE ST 6152 S STATE ST 6153 S GROST 5944 S WALLACE ST | Owned by City | RS-1 B3-2 B3-1 B3-1 B3-1 RS-3 PD 433 RS-2 RS-1 B3-1 B3-1 RS-2 RS-2 RS-2 RM-5 M1-2 M1-2 M1-2 | 18 ASHBURN 19 BEVERLY 19 MORGAN PARK 19 BEVERLY 19 MORGAN PARK 19 BEVERLY 19 MORGAN PARK 20 WOODLAWN 20 WOODLAWN 20 WOODLAWN 20 WASHINGTON PARK 20 GREATER GRAND CROSSING 20 ENGLEWOOD 20 ENGLEWOOD | Unverified Unverified Partially Verified Unverified | 1/18/2005 |
| 25-06-501-003-0000 25-18-419-005-0000 25-19-202-013-0000 25-19-202-011-0000 25-19-202-014-0000 25-19-202-014-0000 25-19-202-014-0000 25-19-210-021-0000 25-19-210-021-0000 25-19-210-021-0000 25-19-316-001-0000 25-17-316-001-0000 25-17-316-001-0000 25-17-316-001-0000 25-17-316-001-0000 25-17-316-001-0000 25-17-316-001-0000 25-17-316-001-0000 20-14-311-036-0000 20-14-312-001-0000 20-15-312-001-0000 20-15-312-001-0000 20-16-302-017-0000 20-16-302-017-0000 | 3746 W 84TH PL 9415 S CHARLES ST 11059 S HOMEWOOD AVE 11226 S VINCENNES AVE 11222 S VINCENNES AVE 11222 S VINCENNES AVE 11228 S VINCENNES AVE 11290 S VINCENNES AVE 11290 S VINCENNES AVE 11200 S CHURCH ST 2150 W 110TH PL 9457 S WINCHESTER AVE 11220 S VINCENNES AVE 1551 W 109TH ST 10553 S CHURCH ST 11228 S HERMOSA AVE 1126 E 62ND ST 6136 S KIMBARK AVE 620S S STATE ST 6152 S STATE ST 805 W G3RD ST 9944 S WALLACE ST 515 W 65TH ST | Owned by City | RS-1 B3-2 B3-1 B3-1 B3-1 RS-3 PD 433 RS-2 RS-1 B1-1 B3-1 RS-2 RS-2 RS-2 RS-5 RM-5 RM-5 M1-2 C1-2 M1-2 C1-2 | 18 ASHBURN 19 BEVERLY 19 MORGAN PARK 19 BEVERLY 19 MORGAN PARK 19 BEVERLY 19 MORGAN PARK 20 WOODLAWN 20 WOODLAWN 20 WOODLAWN 20 WOODLAWN 20 GREATER GRAND CROSSING 20 ENGLEWOOD 20 ENGLEWOOD | Unverified Unverified Partially Verified Unverified Partially Verified Unverified | 1/18/2005 - 5/22/1995 - |
| 25-06-501-003-0000 25-18-419-009-0000 25-19-202-013-0000 25-19-202-013-0000 25-19-202-014-0000 25-19-202-014-0000 25-19-202-014-0000 25-19-210-021-0000 25-19-210-021-0000 25-19-210-010-0000 25-19-202-010-0000 25-19-202-010-0000 25-17-316-001-0000 25-17-316-001-0000 25-17-316-010-0000 25-13-2101-0000 20-15-312-011-0000 20-15-312-011-0000 20-15-312-010-0000 20-16-302-017-0000 20-16-302-017-00000 20-21-110-000-0000 20-21-110-0000000000 | 3746 W 84TH PL 9415 S CHARLES ST 11059 S HOMEWOOD AVE 11226 S VINCENNES AVE 11222 S VINCENNES AVE 11228 S VINCENNES AVE 11228 S VINCENNES AVE 11228 S VINCENNES AVE 11220 S CHURCH ST 2150 W 110TH PL 9457 S WINCHESTER AVE 11220 S VINCENNES AVE 11220 S VINCENNES AVE 11220 S VINCENNES AVE 11220 S VINCENNES AVE 1151 W 109TH ST 11228 S HERMOSA AVE 1126 E 62ND ST 11228 S HERMOSA AVE 1126 E 52ND ST 1125 S STATE ST 1125 S STATE ST 1125 S STATE ST 1125 S STATE ST 1125 W 65TH ST 1125 W 65TH ST | Owned by City | RS-1 B3-2 B3-1 B3-1 B3-1 RS-3 PD 433 RS-2 RS-1 B1-1 B3-1 RS-2 RS-2 RS-2 RM-5 M1-2 M1-2 M1-2 M1-2 RT-4 | 18 ASHBURN 19 BEVERLY 19 MORGAN PARK 20 WOODLAWN 20 WOODLAWN 20 WASHINGTON PARK 20 GREATER GRAND CROSSING 20 ENGLEWOOD 20 ENGLEWOOD 20 ENGLEWOOD 20 ENGLEWOOD | Unverified Unverified Partially Verified Unverified | - - - |
| 25-06-501-003-0000 25-18-419-009-0000 25-19-202-011-0000 25-19-202-011-0000 25-19-202-008-0000 25-19-202-008-0000 25-19-202-008-0000 25-19-210-0021-0000 25-18-318-017-0000 25-08-318-017-0000 25-19-202-010-0000 25-17-316-001-0000 25-17-316-001-0000 25-17-316-001-0000 25-17-316-001-0000 20-14-311-036-0000 20-14-311-036-0000 20-15-312-009-0000 20-15-312-009-0000 20-15-312-009-0000 20-15-312-009-0000 20-15-312-009-0000 20-11-119-006-0000 20-21-1119-006-00000 20-21-111-005-00000 20-21-111-015-00000 | 3746 W 84TH PL 9415 S CHARLES ST 11059 S HOMEWOOD AVE 11226 S VINCENNES AVE 11222 S VINCENNES AVE 11216 S VINCENNES AVE 11216 S VINCENNES AVE 11216 S VINCENNES AVE 11220 S CHURCH ST 2150 W 1107H PL 9457 S WINCHESTER AVE 11220 S CHURCH ST 11220 S CHURCH ST 11220 S CHURCH ST 10553 S CHURCH ST 11226 E 62ND ST 6136 S KIMBARK AVE 6205 S STATE ST 6152 S STATE ST 6154 S GARD ST 515 W 657H ST 515 W 657H ST 435 W 657H ST 435 W 657H ST | Owned by City | RS-1 B3-2 B3-1 B3-1 B3-1 RS-3 PD 433 RS-2 RS-1 B1-1 RS-2 RS-2 RS-2 RM-5 RM-5 RM-5 M1-2 C1-2 M1-2 RT-4 RT-4 | 18 ASHBURN 19 BEVERLY 19 MORGAN PARK 19 BEVERLY 19 MORGAN PARK 19 BEVERLY 19 MORGAN PARK 20 WOODLAWN 20 ENGLEWOOD | Unverified Unverified Partially Verified Unverified | |

| 20.00.420.046.0000 | 1302 W 51ST ST | Ownerd by City | D2 2 | 20 NEW CITY | Mariffe d | 2/42/4000 |
|------------------------------------------|------------------------------------------|------------------------------------|--------------|------------------------------|----------------------------------------------|----------------------------|
| 20-08-129-046-0000 20-16-113-023-0000 | 1302 W 5151 ST 5710 S UNION AVE | Owned by City - Owned by City - | B3-2 RS-3 | 20 NEW CITY 20 ENGLEWOOD | Verified Verified | 3/12/1998 - 3/20/2006 - |
| 20-09-309-018-0000 | 5243 S EMERALD AVE | Owned by City - | RS-3 | 20 NEW CITY | Verified | 6/16/2004 - |
| 20-16-220-017-0000 | 5809 S PERRY AVE | Owned by City - | RS-3 | 20 WASHINGTON PARK | Partially Verified | 12/10/1919 - |
| 20-23-113-036-0000 | 6554 S DREXEL AVE | Owned by City - | RT-4 | 20 WOODLAWN | Partially Verified - | ,, |
| 20-23-113-035-0000 | 6552 S DREXEL AVE | Owned by City - | RT-4 | 20 WOODLAWN | Partially Verified - | - |
| 20-23-106-037-0000 | 6341 S ELLIS AVE | Owned by City - | RT-4 | 20 WOODLAWN | Partially Verified - | - |
| 20-23-104-074-0000 | 6450 S INGLESIDE AVE | Owned by City - | RT-4 | 20 WOODLAWN | Partially Verified - | - |
| 20-23-110-035-0000 | 6454 S MINERVA AVE | Owned by City - | RT-4 | 20 WOODLAWN | Partially Verified - | - |
| 20-23-100-018-0000 | 6354 S MARYLAND AVE | Owned by City - | RM-5 | 20 WOODLAWN | Partially Verified - | - |
| 20-23-106-013-0000 20-16-311-011-0000 | 6343 S ELLIS AVE 501 W 60TH ST | Owned by City - Owned by City - | RT-4 RS-3 | 20 WOODLAWN 20 ENGLEWOOD | Partially Verified - Partially Verified - | - |
| 20-23-104-007-0000 | 6331 S DREXEL AVE | Owned by City - | RT-4 | 20 WOODLAWN | Partially Verified - | _ |
| 20-23-204-001-0000 | 1204 E 63RD ST | Owned by City - | PD 723 | 20 WOODLAWN | Verified | 7/15/1979 - |
| 20-20-223-034-0000 | 6558 S HALSTED ST | Owned by City - | B3-2 | 20 ENGLEWOOD | Partially Verified - | - |
| 20-21-117-023-0000 | 6537 S UNION AVE | Owned by City - | RT-4 | 20 ENGLEWOOD | Partially Verified - | = |
| 20-21-119-016-0000 | 504 W 65TH PL | Owned by City - | RT-4 | 20 ENGLEWOOD | Partially Verified - | - |
| 20-20-223-021-0000 | 6506 S HALSTED ST | Owned by City - | B3-2 | 20 ENGLEWOOD | Partially Verified - | - |
| 20-20-223-020-0000 | 6502 S HALSTED ST | Owned by City - | B3-2 | 20 ENGLEWOOD | Partially Verified - | - |
| 20-21-114-028-0000 | 6432 S STEWART AVE | Owned by City - | RT-4 | 20 ENGLEWOOD | Partially Verified - | - |
| 20-21-114-037-0000 | 6443 S EGGLESTON AVE | Owned by City - | RT-4 | 20 ENGLEWOOD | Partially Verified - | - |
| 20-16-320-029-0000 20-16-313-022-0000 | 6140 S STEWART AVE 544 W 61ST ST | Owned by City - | RS-3 RS-3 | 20 ENGLEWOOD 20 ENGLEWOOD | Partially Verified - | - |
| 20-14-408-010-0000 | 6149 S KIMBARK AVE | Owned by City - Owned by City - | RS-3 RM-5 | 20 WOODLAWN | Partially Verified - Partially Verified - | - |
| 20-22-206-001-0000 | 703 E 63RD ST | Owned by City - | B3-3 | 20 WOODLAWN | Verified | 9/10/1998 - |
| 20-23-220-006-0000 | 1419 E 65TH PL | Owned by City - | RM-5 | 20 WOODLAWN | Verified | 10/22/1996 - |
| 20-14-317-015-0000 | 1116 E 63RD ST | Owned by City - | PD 723 | 20 WOODLAWN | Verified | 12/23/1998 - |
| 20-16-323-023-0000 | 438 W ENGLEWOOD AVE | Owned by City - | RS-3 | 20 ENGLEWOOD | Verified | 11/9/1998 - |
| 20-23-210-012-0000 | 6442 S KIMBARK AVE | Owned by City - | RS-2 | 20 WOODLAWN | Unverified - | - |
| 20-23-100-016-0000 | 6350 S MARYLAND AVE | Owned by City - | RM-5 | 20 WOODLAWN | Unverified - | = |
| 20-23-101-017-0000 | 852 E 64TH ST | Owned by City - | RM-5 | 20 WOODLAWN | Unverified - | - |
| 20-23-105-009-0000 | 6344 S INGLESIDE AVE | Owned by City - | RT-4 | 20 WOODLAWN | Unverified - | - |
| 20-14-316-026-0000 | 1000 E 63RD ST | Owned by City - | PD 723 | 20 WOODLAWN | Unverified - | - |
| 20-14-318-016-0000 | 1160 E 63RD ST | Owned by City - | PD 723 | 20 WOODLAWN | Unverified - | - |
| 20-08-305-006-0000 | 1309 W 51ST ST | Owned by City - | B3-2 | 20 NEW CITY | Verified | 6/8/2004 - |
| 20-22-204-003-0000 | 611 E 63RD ST | Owned by City - | B3-3 | 20 WOODLAWN | Unverified - | - |
| 20-15-116-017-0000 | 5722 S PRAIRIE AVE | Owned by City - | RM-5 | 20 WASHINGTON PARK | Unverified - | - |
| 20-16-212-011-0000 20-16-100-073-0000 | 5702 S LA SALLE ST 5659 S HALSTED ST | Owned by City - Owned by City - | RS-3 C1-2 | 20 ENGLEWOOD 20 ENGLEWOOD | Unverified - Unverified - | = |
| 20-16-100-075-0000 | 5545 S HALSTED ST | Owned by City - Owned by City - | B3-2 | 20 ENGLEWOOD 20 ENGLEWOOD | Unverified - | - |
| 20-16-101-025-0000 | 5621 S EMERALD AVE | Owned by City - | RS-3 | 20 ENGLEWOOD 20 ENGLEWOOD | Unverified - | |
| 20-16-101-045-0000 | 5526 S UNION AVE | Owned by City - | RS-3 | 20 ENGLEWOOD | Unverified - | |
| 20-16-102-029-0000 | 5541 S UNION AVE | Owned by City - | RS-3 | 20 ENGLEWOOD | Unverified - | = |
| 20-16-415-009-0000 | 6123 S STEWART AVE | Owned by City - | RS-3 | 20 ENGLEWOOD | Unverified - | - |
| 20-16-415-011-0000 | 6125 S STEWART AVE | Owned by City - | RS-3 | 20 ENGLEWOOD | Unverified - | - |
| 20-16-415-042-0000 | 338 W 61ST PL | Owned by City - | RS-3 | 20 ENGLEWOOD | Unverified - | = |
| 20-16-422-015-0000 | 218 W 63RD ST | Owned by City - | M1-2 | 20 ENGLEWOOD | Unverified - | = |
| 20-15-122-023-0000 | 5806 S PRAIRIE AVE | Owned by City - | B3-3 | 20 WASHINGTON PARK | Unverified - | - |
| 20-15-313-057-0000 | 6671 S MICHIGAN AVE | Owned by City - | RT-4 | 20 GREATER GRAND CROSSING | Unverified - | - |
| 20-15-316-006-0000 | 6129 S PRAIRIE AVE | Owned by City - | RM-5 | 20 WASHINGTON PARK | Unverified - | - |
| 20-15-123-009-0000 | 5855 S PRAIRIE AVE | Owned by City - | RM-5 | 20 WASHINGTON PARK | Unverified - | - |
| 20-16-402-009-0000 | 327 W 59TH PL | Owned by City - | RS-3 | 20 ENGLEWOOD | Unverified - | - |
| 20-15-404-022-0000 | 6026 S ST LAWRENCE AVE | Owned by City - Owned by City - | RM-5 C1-2 | 20 WOODLAWN | Unverified - | - |
| 20-16-112-008-0000 20-16-112-011-0000 | 5727 S HALSTED ST 5737 S HALSTED ST | Owned by City - Owned by City - | C1-2 C1-2 | 20 ENGLEWOOD 20 ENGLEWOOD | Unverified - Unverified - | - |
| 20-16-409-015-0000 | 315 W 60TH PL | Owned by City - | RS-3 | 20 ENGLEWOOD 20 ENGLEWOOD | Unverified - | - |
| 20-16-409-020-0000 | 338 W 61ST ST | Owned by City - | RS-3 | 20 ENGLEWOOD | Unverified - | _ |
| 20-08-124-022-0000 | 5051 S ASHLAND AVE | Owned by City - | B3-2 | 20 NEW CITY | Unverified - | = |
| 20-15-317-001-0000 | 6109 S CALUMET AVE | Owned by City - | RT-3.5 | 20 WASHINGTON PARK | Unverified - | - |
| 20-15-111-006-0000 | 5625 S PRAIRIE AVE | Owned by City - | RM-5 | 20 WASHINGTON PARK | Unverified - | - |
| 20-15-111-007-0000 | 5643 S PRAIRIE AVE | Owned by City - | RM-5 | 20 WASHINGTON PARK | Unverified - | = |
| 20-08-107-028-0000 | 4743 S ELIZABETH ST | Owned by City - | RS-3 | 20 NEW CITY | Unverified - | - |
| 20-08-307-014-0000 | 5129 S ELIZABETH ST | Owned by City - | RT-4 | 20 NEW CITY | Unverified - | - |
| 20-08-411-003-0000 | 5205 S CARPENTER ST | Owned by City - | RS-3 | 20 NEW CITY | Unverified - | = |
| 20-08-416-001-0000 | 5301 S MAY ST | Owned by City - | RS-3 | 20 NEW CITY | Unverified - | - |
| 20-15-100-006-0000 | 5527 S STATE ST | Owned by City - | B1-2 | 20 WASHINGTON PARK | Unverified - | - |
| 20-08-310-006-0000 | 5217 S LAFLIN ST | Owned by City - | RS-3 | 20 NEW CITY | Unverified - | - |
| 20-08-115-046-0000 20-08-214-033-0000 | 4852 S RACINE AVE 5026 S MAY ST | Owned by City - Owned by City - | RS-3 RS-3 | 20 NEW CITY 20 NEW CITY | Unverified - Unverified - | - |
| 20-09-309-020-0000 | 5249 S EMERALD AVE | Owned by City - | RS-3 | 20 NEW CITY | Unverified - | _ |
| 20-08-422-036-0000 | 5334 S HALSTED ST | Owned by City - | C1-2 | 20 NEW CITY | Unverified - | - |
| 20-08-426-023-0000 | 5420 S MORGAN ST | Owned by City - | RS-3 | 20 NEW CITY | Unverified - | - |
| 20-15-108-001-0000 | 5601 S WABASH AVE | Owned by City - | RT-4 | 20 WASHINGTON PARK | Unverified - | - |
| 20-15-108-030-0000 | 5624 S MICHIGAN AVE | Owned by City - | RM-5 | 20 WASHINGTON PARK | Unverified - | - |
| 20-08-401-002-0000 | 5103 S MAY ST | Owned by City - | B3-2 | 20 NEW CITY | Unverified - | - |
| 20-08-216-038-0000 | 1054 W 51ST ST | Owned by City - | B3-2 | 20 NEW CITY | Unverified - | - |
| 20-08-216-046-0000 | 1032 W 51ST ST | Owned by City - | B3-2 | 20 NEW CITY | Unverified - | - |
| 20-08-220-002-0000 | 5039 S MORGAN ST | Owned by City - | RS-3 | 20 NEW CITY | Unverified - | - |
| 20-08-401-049-0000 20-08-402-024-0000 | 5159 S MAY ST 5100 S CARPENTER ST | Owned by City - Owned by City - | RS-3 B3-2 | 20 NEW CITY 20 NEW CITY | Unverified - Unverified - | = |
| 20-08-402-040-0000 | 5146 S CARPENTER ST | Owned by City - | RS-3 | 20 NEW CITY | Unverified - | - |
| 20-15-303-027-0000 | 5922 S PRAIRIE AVE | Owned by City - | RM-5 | 20 WASHINGTON PARK | Unverified - | _ |
| 20-08-407-030-0000 | 824 W 52ND ST | Owned by City - | RS-3 | 20 NEW CITY | Unverified - | _ |
| 20-08-407-031-0000 | 820 W 52ND ST | Owned by City - | RS-3 | 20 NEW CITY | Unverified - | - |
| 20-08-129-028-0000 | 5024 S THROOP ST | Owned by City - | RS-3 | 20 NEW CITY | Unverified - | - |
| 20-08-129-035-0000 | 5040 S THROOP ST | Owned by City - | RS-3 | 20 NEW CITY | Unverified - | = |
| 20-08-130-028-0000 | 5024 S ELIZABETH ST | Owned by City - | RS-3 | 20 NEW CITY | Unverified - | - |
| 20-08-130-033-0000 | 5038 S ELIZABETH ST | Owned by City - | RS-3 | 20 NEW CITY | Unverified - | - |
| 20-15-109-049-0000 | 5638 S INDIANA AVE | Owned by City - | RM-5 | 20 WASHINGTON PARK | Unverified - | - |
| 20-23-110-036-0000 | 6452 S MINERVA AVE | Owned by City - | RT-4 | 20 WOODLAWN | Unverified - | - |
| 20-21-204-031-0000 | 6210 S STEWART AVE | Owned by City - | RS-3 | 20 ENGLEWOOD | Unverified - | - |
| 20-22-228-026-0000 | 6612 S CHAMPLAIN AVE | Owned by City - Owned by City - | RT-4 | 20 WOODLAWN | Unverified - | - |
| 20-22-200-032-0000 20-22-202-001-0000 | 6350 S VERNON AVE 6305 S EBERHART AVE | Owned by City - Owned by City - | RT-4 B3-3 | 20 WOODLAWN 20 WOODLAWN | Unverified - Unverified - | - |
| 20-21-210-024-0000 | 6542 S ROSS AVE | Owned by City - | RT-4 | 20 ENGLEWOOD | Unverified - | - |
| 20-16-414-044-0000 | 6016 S STATE ST | Owned by City - | C1-2 | 20 WASHINGTON PARK | Verified | 4/15/2005 - |
| 20-15-312-031-0000 | 6140 S STATE ST | Owned by City - | M1-2 | 20 GREATER GRAND CROSSING | Unverified - | -//13/2003 |
| 20-22-205-006-0000 | 655 E 63RD ST | Owned by City - | B3-3 | 20 WOODLAWN | Unverified - | - |
| 20-16-300-082-0000 | 5940 S UNION AVE | Owned by City - | RS-3 | 20 ENGLEWOOD | Unverified - | - |
| 20-21-112-035-0000 | 6450 S NORMAL BLVD | Owned by City - | RT-4 | 20 ENGLEWOOD | Unverified - | - |
| 20-08-411-013-0000 | 5225 S CARPENTER ST | Owned by City - | RS-3 | 20 NEW CITY | Unverified - | - |
| | | | | | | |

| | 6151 S STATE ST | Owned by City | - | M1-2 | 20 WASHINGTON PARK | Unverified | = | - |
|--------------------------------------------------------------------------------------------------------------------------------------------------------------------------------------------------------------------------------------------------------------------------------------------------------------------------------------------------------------------------------------------------------------------------------------------------------------------------------------------------------------------------------------------------------------------------------------------------------------------------------------------------------------------------------------------------------------------------------------------------------------------------------------------------------------------------------------------------------------------------------------------------------------------------------------------------------------------------------------------------------------------------------------------------------------------------------------------------------------------------------------------------------------------------------------------------------------------------------------------------------------------------------------------------------------------------------------------------------------------------------------------------------------------------------------------------------------------------------------------------------------------------------------------------------------------------------------------------------------------------------------------------------------------------------------------------------------------------------------------------------------------------------------------------------------------------------------------------------------------------------------------------------------------------------------------------------------------------------------------------------------------------------------------------------------------------------------------------------------------------------|--------------------------------------------------------------------------------------------------------------------------------------------------------------------------------------------------------------------------------------------------------------------------------------------------------------------------------------------------------------------------------------------------------------------------------------------------------------------------------------------------------------------------------------------------------------------------------------------------------------------------------------------------------------------------------------------------------------------------------------------------------------------------------------------------------------------------------------------------------------------------------------------------------------------------------------------------------------------------------------------------------------------------------------------------------------------------------------------------------------------------------------------------------------------------------------------------------------------------------------------------------------------------------------------------------------------------------------------------------------------------------------------------------------------------------------------------------------------------------------------------------------------------------------------------------------------------------------------------------------------------------------------------------------------------------------------------------------------------------------------------------------------------------------------------------------------------------------------------------------------------------------------------------------------------------------------------------------------------------------------------------------------------------------------------------------------------------------------------------------------------------|--------------------------------------------------------------------------------------------------------------------------------------------------------------------------------------------------------------------------------------------------------------------------------------------------------------------------------------------------------------------------------------------------------------------------------------------------------------------------------------------------------------------------------------------------------------------------------------------------------------------------------------------------------------------------------------------------------------------------------------------------------------------------------------------------------------------------------------------------------------------------------------------------------------------------------------------------------------------------------------------------------------------------------------------------------------------------------------------------------------------------------------------------------------------------------------------------------------------------------------------------------------------------------------------------------------------------------------------------------------------------------------------------------------------------------------------------------------------------------------------------------------------------------------------------------------------------------------------------------------------------------------------------------------------------------------------------------------------------------------------------------------------------------------------------------------------------------------------------------------------------------------------------------------------------------------------------------------------------------------------------------------------------------------------------------------------------------------------------------------------------------|------------------|--------------------------------------------------------------------------------------------------------------------------------------------------------------------------------------------------------------------------------------------------------------------------------------------------------------------------------------------------------------------------------------------------------------------------------------------------------------------------------------------------------------------------------------------------------------------------------------------------------------------------------------------------------------------------------------------------------------------------------------------------------------------------------------------------------------------------------------------------------------------------------------------------------------------------------------------------------------------------------------------------------------------------------------------------------------------------------------------------------------------------------------------------------------------------------------------------------------------------------------------------------------------------------------------------------------------------------------------------------------------------------------------------------------------------------------------------------------------------------------------------------------------------------------------------------------------------------------------------------------------------------------------------------------------------------------------------------------------------------------------------------------------------------------------------------------------------------------------------------------------------------------------------------------------------------------------------------------------------------------------------------------------------------------------------------------------------------------------------------------------------------------------------------------------------------------------------------------------------------------------------------------------------------------------------------------------------------------------------------------------------------------------------------------------------------------------------------------------------------------------------------------------------------------------------------------------------------------------------------------------------------------------------------------------------------------------------------------------------------------------------------------------------------------------------------------------------------------|--------------------------------------------------------------------------------------------------------------------------------------------------------------------------------------------------------------------------------------------------------------------------------------------------------------------------------------------------------------------------------------------------------------------------------------------------------------------------------------------------------------------------------------------------------------------------------------------------------------------------------------------------------------------------------------------------------------------------------------------------------------------------------------------------------------------------------------------------------------------------------------------------------------------------------------------------------------------------------------------------------------------------------------------------------------------------------------------------------------------------------------------------------------------------------------------------------------------------------------------------------------------------------------------------------------------------------------------------------------------------------------------------------------------------------------------------------------------------------------------------------------------------------------------------------------------------------------------------------------------------------------------------------------------------------------------------------------------------------------------------------------------------------------------------------------------------------------------------------------------------------------------------------------------------------------------------------------------------------------------------------------------------------------------------------------------------------------------------------------------------------|-----------------------------------------------------------------------------------------------------------------------------------------------------------------------------------------------------------------------------------------------------------------------------------------------------------------------------------------------------------------------------------------------------------------------------------------------------------------------------------------------------------------------------------------------------------------------------------------------------------------------------------------------------------------------------------------------------------------------------------------------------------------------------------------------------------------------------------------------|--------------------------------|---|
| | 6150 S STATE ST | Owned by City | - | M1-2 | 20 GREATER GRAND CROSSING | Unverified | - | - |
| 20-15-312-042-0000 | 6130 S STATE ST | Owned by City | - | M1-2 | 20 GREATER GRAND CROSSING | Unverified | - | - |
| 20-16-302-005-0000 | 5921 S LOWE AVE | Owned by City | - | M1-2 | 20 ENGLEWOOD | Unverified | - | - |
| 20-16-309-017-0000 | 611 W 60TH ST | Owned by City | - | RS-3 | 20 ENGLEWOOD | Unverified | = | - |
| 20-16-302-031-0000 | 600 W 60TH ST | Owned by City | - | RS-3 | 20 ENGLEWOOD | Unverified | - | _ |
| | 6528 S HALSTED ST | Owned by City | _ | B3-2 | 20 ENGLEWOOD | Unverified | _ | _ |
| | 6524 S NORMAL BLVD | Owned by City | _ | RT-4 | 20 ENGLEWOOD | Unverified | _ | _ |
| | 6434 S PARNELL AVE | | | | | | | |
| | | Owned by City | - | RT-4 | 20 ENGLEWOOD | Unverified | - | - |
| | 6415 S PARNELL AVE | Owned by City | - | RT-4 | 20 ENGLEWOOD | Unverified | - | - |
| 20-21-105-038-0000 | 6358 S NORMAL BLVD | Owned by City | - | RT-4 | 20 ENGLEWOOD | Unverified | - | - |
| 20-16-317-032-0000 | 6114 S STEWART AVE | Owned by City | - | RS-3 | 20 ENGLEWOOD | Unverified | - | - |
| 20-16-314-027-0000 | 424 W 61ST ST | Owned by City | - | RS-3 | 20 ENGLEWOOD | Unverified | - | - |
| 20-07-223-027-0000 | 4922 S ASHLAND AVE | Owned by City | - | B3-2 | 20 NEW CITY | Unverified | = | - |
| 20-22-215-001-0000 | 6407 S EVANS AVE | Owned by City | Υ | RT-4 | 20 WOODLAWN | Partially Verified | - | _ |
| | 5839 S SHIELDS AVE | Owned by City | _ | RS-3 | 20 ENGLEWOOD | Unverified | = | _ |
| | 5815 S INDIANA AVE | Owned by City | _ | RM-5 | 20 WASHINGTON PARK | Verified | 9/19/1980 | _ |
| | 700 W GARFIELD BLVD | | _ | | | | | |
| | | Owned by City | - | RS-3 | 20 NEW CITY | Verified | 1/9/2002 | |
| | 5700 S EMERALD AVE | Owned by City | - | RS-3 | 20 ENGLEWOOD | Verified | 8/18/1999 | |
| 20-08-129-019-0000 | 5000 S THROOP ST | Owned by City | - | RS-3 | 20 NEW CITY | Verified | 12/15/1999 | - |
| 20-08-430-013-0000 | 5436 S HALSTED ST | Owned by City | - | B3-2 | 20 NEW CITY | Verified | 12/16/1998 | - |
| 20-08-127-037-0000 | 1424 W 51ST ST | Owned by City | - | B3-2 | 20 NEW CITY | Verified | 3/9/2005 | - |
| 20-23-115-029-0000 | 6528 S ELLIS AVE | Owned by City | - | RT-4 | 20 WOODLAWN | Partially Verified | - | _ |
| | 6526 S ELLIS AVE | Owned by City | _ | RT-4 | 20 WOODLAWN | Partially Verified | _ | _ |
| | 6524 S ELLIS AVE | | | RT-4 | 20 WOODLAWN | Partially Verified | | |
| | | Owned by City | - | | | | - | - |
| | 1415 E 65TH PL | Owned by City | - | RM-5 | 20 WOODLAWN | Partially Verified | - | - |
| | 1436 E 65TH PL | Owned by City | - | RM-5 | 20 WOODLAWN | Partially Verified | - | - |
| 20-23-115-001-0000 | 6503 S INGLESIDE AVE | Owned by City | - | RT-4 | 20 WOODLAWN | Partially Verified | - | - |
| 20-16-314-004-0000 | 447 W 60TH PL | Owned by City | - | RS-3 | 20 ENGLEWOOD | Partially Verified | = | - |
| | 6236 S UNIVERSITY AVE | Owned by City | - | PD 723 | 20 WOODLAWN | Partially Verified | - | _ |
| | 4842 S MAY ST | Owned by City | _ | M2-2 | 20 NEW CITY | Verified | 2/19/2004 | _ |
| | 506 W 65TH PL | | | RT-4 | 20 NEW CITY 20 ENGLEWOOD | Partially Verified | 2/15/2004 | |
| | | Owned by City | - | | | , | - | - |
| | 6421 S NORMAL BLVD | Owned by City | - | RT-4 | 20 ENGLEWOOD | Partially Verified | = | - |
| 20-21-105-042-0000 | 412 W 64TH ST | Owned by City | - | RT-4 | 20 ENGLEWOOD | Partially Verified | - | - |
| 20-21-104-023-0000 | 6315 S PARNELL AVE | Owned by City | - | PD 280 | 20 ENGLEWOOD | Partially Verified | - | - |
| 20-21-106-021-0000 | 6306 S EGGLESTON AVE | Owned by City | - | PD 280 | 20 ENGLEWOOD | Partially Verified | - | _ |
| | 410 W 62ND ST | Owned by City | - | RS-3 | 20 ENGLEWOOD | Partially Verified | - | _ |
| | 520 W 61ST PL | Owned by City | | RS-3 | 20 ENGLEWOOD | Partially Verified | | |
| | | | | | | | | |
| | 6110 S NORMAL BLVD | Owned by City | - | RS-3 | 20 ENGLEWOOD | Partially Verified | - | - |
| | 6108 S NORMAL BLVD | Owned by City | - | RS-3 | 20 ENGLEWOOD | Partially Verified | - | - |
| 20-22-205-014-0000 | 6329 S CHAMPLAIN AVE | Owned by City | - | RT-4 | 20 WOODLAWN | Verified | 10/25/1979 | - |
| 20-22-213-036-0000 | 642 E 65TH ST | Owned by City | - | RT-4 | 20 WOODLAWN | Verified | 9/27/1990 | - |
| 20-15-123-004-0000 | 5823 S PRAIRIE AVE | Owned by City | - | RM-5 | 20 WASHINGTON PARK | Verified | 3/31/1977 | _ |
| | 5144 S CARPENTER ST | Owned by City | _ | RS-3 | 20 NEW CITY | Verified | 11/30/1999 | |
| | 1408 E 65TH PL | | | RM-5 | 20 WOODLAWN | Unverified | 11,30,1333 | |
| | | Owned by City | - | | | | - | - |
| | 6405 S WOODLAWN AVE | Owned by City | - | RS-2 | 20 WOODLAWN | Unverified | - | - |
| 20-23-203-015-0000 | 6345 S DORCHESTER AVE | Owned by City | - | PD 456 | 20 WOODLAWN | Unverified | - | - |
| 20-23-101-006-0000 | 6347 S MARYLAND AVE | Owned by City | - | RM-5 | 20 WOODLAWN | Unverified | - | - |
| 20-14-317-027-0000 | 1128 E 63RD ST | Owned by City | - | PD 723 | 20 WOODLAWN | Unverified | = | - |
| 20-14-317-029-0000 | 6244 S UNIVERSITY AVE | Owned by City | - | PD 723 | 20 WOODLAWN | Unverified | - | _ |
| | 6215 S UNIVERSITY AVE | Owned by City | _ | RM-5 | 20 WOODLAWN | Unverified | _ | _ |
| | 1304 W 51ST ST | | | | | | 12/30/1999 | |
| | | | | | | | | - |
| | | Owned by City | - | B3-2 | 20 NEW CITY | Verified | 12/30/1999 | |
| 20-22-204-004-0000 | 615 E 63RD ST | Owned by City | - | B3-3 | 20 WOODLAWN | Unverified | - | - |
| 20-22-204-004-0000 | | | - | | | | - | - |
| 20-22-204-004-0000 20-15-117-009-0000 | 615 E 63RD ST | Owned by City | - | B3-3 | 20 WOODLAWN | Unverified | - - - | - |
| 20-22-204-004-0000 20-15-117-009-0000 20-16-216-042-0000 | 615 E 63RD ST 5743 S PRAIRIE AVE 5800 S PRINCETON AVE | Owned by City Owned by City Owned by City | - - - - | B3-3 RM-5 RS-3 | 20 WOODLAWN 20 WASHINGTON PARK 20 ENGLEWOOD | Unverified Unverified Unverified | | - |
| 20-22-204-004-0000 20-15-117-009-0000 20-16-216-042-0000 20-16-100-026-0000 | 615 E 63RD ST 5743 S PRAIRIE AVE 5800 S PRINCETON AVE 5631 S HALSTED ST | Owned by City Owned by City Owned by City Owned by City | - | B3-3 RM-5 RS-3 C1-2 | 20 WOODLAWN 20 WASHINGTON PARK 20 ENGLEWOOD 20 ENGLEWOOD | Unverified Unverified Unverified Unverified | 12/30/1555 - - - | |
| 20-22-204-004-0000 20-15-117-009-0000 20-16-216-042-0000 20-16-100-026-0000 20-16-120-008-0000 | 615 E 63RD ST 5743 S PRAIRIE AVE 5800 S PRINCETON AVE 5631 S HALSTED ST 5839 S HALSTED ST | Owned by City Owned by City Owned by City Owned by City Owned by City | - | B3-3 RM-5 RS-3 C1-2 M1-2 | 20 WOODLAWN 20 WASHINGTON PARK 20 ENGLEWOOD 20 ENGLEWOOD 20 ENGLEWOOD | Unverified Unverified Unverified Unverified Unverified | | |
| 20-22-204-004-0000 20-15-117-009-0000 20-16-216-042-0000 20-16-100-026-0000 20-16-120-008-0000 20-16-200-012-0000 | 615 E 63RD ST 5743 S PRAIRIE AVE 5800 S PRINCETON AVE 5631 S HALSTED ST 5839 S HALSTED ST 5529 S STEWART AVE | Owned by City Owned by City Owned by City Owned by City Owned by City Owned by City | - - - | B3-3 RM-5 RS-3 C1-2 M1-2 RS-3 | 20 WOODLAWN 20 WASHINGTON PARK 20 ENGLEWOOD 20 ENGLEWOOD 20 ENGLEWOOD 20 ENGLEWOOD | Unverified Unverified Unverified Unverified Unverified Unverified | 12/30/1355 - - - - | |
| 20-22-204-004-0000 20-15-117-009-0000 20-16-216-042-0000 20-16-100-026-0000 20-16-120-008-0000 20-16-120-0012-0000 20-16-415-012-0000 | 615 E 63RD ST 5743 S PRAIRIE AVE 5800 S PRINCETON AVE 5631 S HALSTED ST 5839 S HALSTED ST 52529 S STEWART AVE 6125 S STEWART AVE | Owned by City Owned by City Owned by City Owned by City Owned by City Owned by City Owned by City | - - - - | B3-3 RM-5 RS-3 C1-2 M1-2 RS-3 RS-3 | 20 WOODLAWN 20 WASHINGTON PARK 20 ENGLEWOOD 20 ENGLEWOOD 20 ENGLEWOOD 20 ENGLEWOOD 20 ENGLEWOOD 20 ENGLEWOOD | Unverified Unverified Unverified Unverified Unverified Unverified Unverified | | |
| 20-22-204-004-0000 20-15-117-009-0000 20-16-216-042-0000 20-16-100-026-0000 20-16-120-008-0000 20-16-200-012-0000 20-16-415-012-0000 20-16-415-012-0000 20-16-219-043-0000 | 615 E 63RD ST 5743 S PRAIRIE AVE 5800 S PRINCETON AVE 5631 S HALSTED ST 5839 S HALSTED ST 5529 S STEWART AVE 6125 S STEWART AVE 5756 S PERRY AVE | Owned by City | - - - | B3-3 RM-5 RS-3 C1-2 M1-2 RS-3 RS-3 M1-1 | 20 WOODLAWN 20 WASHINGTON PARK 20 ENGLEWOOD 20 ENGLEWOOD 20 ENGLEWOOD 20 ENGLEWOOD 20 ENGLEWOOD 20 ENGLEWOOD 20 WASHINGTON PARK | Unverified Unverified Unverified Unverified Unverified Unverified Unverified Unverified | | |
| 20-22-204-004-0000 20-15-117-009-0000 20-16-116-042-0000 20-16-100-026-0000 20-16-120-008-0000 20-16-120-008-0000 20-16-415-012-0000 20-16-219-043-0000 20-15-123-013-0000 | 615 E 63RD ST 5743 S PRAIRIE AVE 5800 S PRINCETON AVE 5631 S HALSTED ST 5839 S HALSTED ST 5529 S STEWART AVE 6125 S STEWART AVE 5756 S PERRY AVE 5814 S CALUMET AVE | Owned by City Owned by City Owned by City Owned by City Owned by City Owned by City Owned by City | - - - - | B3-3 RM-5 RS-3 C1-2 M1-2 RS-3 RS-3 M1-1 RM-5 | 20 WOODLAWN 20 WASHINGTON PARK 20 ENGLEWOOD 20 ENGLEWOOD 20 ENGLEWOOD 20 ENGLEWOOD 20 ENGLEWOOD 20 ENGLEWOOD | Unverified | 12/30/1379 | |
| 20-22-204-004-0000 20-15-117-009-0000 20-16-116-042-0000 20-16-100-026-0000 20-16-120-008-0000 20-16-120-008-0000 20-16-415-012-0000 20-16-219-043-0000 20-15-123-013-0000 | 615 E 63RD ST 5743 S PRAIRIE AVE 5800 S PRINCETON AVE 5631 S HALSTED ST 5839 S HALSTED ST 5529 S STEWART AVE 6125 S STEWART AVE 5756 S PERRY AVE | Owned by City | - - - - | B3-3 RM-5 RS-3 C1-2 M1-2 RS-3 RS-3 M1-1 | 20 WOODLAWN 20 WASHINGTON PARK 20 ENGLEWOOD 20 ENGLEWOOD 20 ENGLEWOOD 20 ENGLEWOOD 20 ENGLEWOOD 20 ENGLEWOOD 20 WASHINGTON PARK | Unverified Unverified Unverified Unverified Unverified Unverified Unverified Unverified | 12/30/1999 | |
| 20-22-204-004-0000 20-15-117-009-0000 20-16-110-009-0000 20-16-100-026-0000 20-16-120-008-0000 20-16-120-0012-0000 20-16-219-043-0000 20-16-219-043-0000 20-15-123-013-0000 20-16-123-077-0000 | 615 E 63RD ST 5743 S PRAIRIE AVE 5800 S PRINCETON AVE 5631 S HALSTED ST 5839 S HALSTED ST 5529 S STEWART AVE 6125 S STEWART AVE 5756 S PERRY AVE 5814 S CALUMET AVE | Owned by City | - - - - | B3-3 RM-5 RS-3 C1-2 M1-2 RS-3 RS-3 M1-1 RM-5 | 20 WOODLAWN 20 WASHINGTON PARK 20 ENGLEWOOD 20 ENGLEWOOD 20 ENGLEWOOD 20 ENGLEWOOD 20 ENGLEWOOD 20 WASHINGTON PARK 20 WASHINGTON PARK | Unverified | 12/30/1399 | |
| 20-22-204-004-0000 20-15-117-009-0000 20-16-116-0042-0000 20-16-100-026-0000 20-16-120-008-0000 20-16-200-012-0000 20-16-219-043-0000 20-16-219-043-0000 20-15-123-013-0000 20-15-123-013-0000 20-16-10-0000 20-16-10-0000 | 615 E 63RD ST 5743 S PRAIRIE AVE 5800 S PRINCETON AVE 5631 S HALSTED ST 5839 S HALSTED ST 529 S STEWART AVE 6125 S STEWART AVE 5756 S PERRY AVE 5814 S CALUMET AVE 5634 S LOWE AVE | Owned by City Owned by City | - - - - | B3-3 RM-5 RS-3 C1-2 M1-2 RS-3 RS-3 M1-1 RM-5 RS-3 | 20 WOODLAWN 20 WASHINGTON PARK 20 ENGLEWOOD 20 ENGLEWOOD 20 ENGLEWOOD 20 ENGLEWOOD 20 ENGLEWOOD 20 ENGLEWOOD 20 WASHINGTON PARK 20 WASHINGTON PARK 20 ENGLEWOOD | Unverified | 11/30/1999 | |
| 20-22-204-004-0000 20-15-117-009-0000 20-16-116-042-0000 20-16-100-026-0000 20-16-120-008-0000 20-16-120-008-0000 20-16-219-043-0000 20-16-219-043-0000 20-16-122-077-0000 20-16-102-077-0000 20-16-102-075-0000 20-16-400-035-0000 | 615 E 63RD ST 5743 S PRAIRIE AVE 5800 S PRINCETON AVE 5631 S HALSTED ST 5839 S HALSTED ST 5529 S STEWART AVE 6125 S STEWART AVE 5756 S PERRY AVE 5814 S CALUMET AVE 5634 S LOWE AVE 5922 S PRINCETON AVE 341 W 59TH PL | Owned by City Owned by City | - - - - | B3-3 RM-5 RS-3 C1-2 M1-2 RS-3 RS-3 M1-1 RM-5 RS-3 RS-3 RS-3 | 20 WOODLAWN 20 WASHINGTON PARK 20 ENGLEWOOD 20 ENGLEWOOD 20 ENGLEWOOD 20 ENGLEWOOD 20 ENGLEWOOD 20 WASHINGTON PARK 20 WASHINGTON PARK 20 ENGLEWOOD 20 ENGLEWOOD 20 ENGLEWOOD 20 ENGLEWOOD | Unverified | | |
| 20-22-204-004-0000 20-15-117-009-0000 20-16-110-009-0000 20-16-100-026-0000 20-16-120-008-0000 20-16-120-008-0000 20-16-219-043-0000 20-16-219-043-0000 20-16-102-077-0000 20-16-400-035-0000 20-16-400-035-0000 20-16-418-007-0000 | 615 E 63RD ST 5743 S PRAIRIE AVE 5800 S PRINCETON AVE 5631 S HALSTED ST 5839 S HALSTED ST 5839 S TEWART AVE 6125 S STEWART AVE 6125 S STEWART AVE 5756 S PERRY AVE 5814 S CALUMET AVE 5922 S PRINCETON AVE | Owned by City | - - - - | B3-3 RM-5 RS-3 C1-2 M1-2 RS-3 RS-3 M1-1 RM-5 RS-3 RS-3 RS-3 RS-3 | 20 WOODLAWN 20 WASHINGTON PARK 20 ENGLEWOOD 20 ENGLEWOOD 20 ENGLEWOOD 20 ENGLEWOOD 20 ENGLEWOOD 20 WASHINGTON PARK 20 WASHINGTON PARK 20 ENGLEWOOD 20 ENGLEWOOD 20 ENGLEWOOD 20 ENGLEWOOD 20 ENGLEWOOD 20 ENGLEWOOD | Unverified | | |
| 20-22-204-004-0000 20-15-117-009-0000 20-16-1042-0000 20-16-100-026-0000 20-16-120-008-0000 20-16-200-012-0000 20-16-219-043-0000 20-16-219-043-0000 20-15-123-013-0000 20-16-400-035-0000 20-16-402-005-0000 20-16-403-0000 | 615 E 63RD ST 5743 S PRAIRIE AVE 5800 S PRINCETON AVE 5631 S HALSTED ST 5839 S HALSTED ST 5529 S STEWART AVE 6125 S STEWART AVE 6125 S STEWART AVE 5756 S PERRY AVE 5814 S CALUMET AVE 5634 S LOWE AVE 5922 S PRINCETON AVE 341 W 59TH PL 6159 S PRINCETON AVE 5945 S PRINCETON AVE | Owned by City | - - - - | B3-3 RM-5 RS-3 C1-2 M1-2 RS-3 RS-3 M1-1 RM-5 RS-3 RS-3 RS-3 RS-3 RS-3 | 20 WOODLAWN 20 WASHINGTON PARK 20 ENGLEWOOD 20 ENGLEWOOD 20 ENGLEWOOD 20 ENGLEWOOD 20 ENGLEWOOD 20 WASHINGTON PARK 20 WASHINGTON PARK 20 ENGLEWOOD | Unverified | | |
| 20-22-204-004-0000 20-15-117-009-0000 20-16-116-042-0000 20-16-100-026-0000 20-16-120-008-0000 20-16-120-008-0000 20-16-219-043-0000 20-16-219-043-0000 20-16-122-077-0000 20-16-102-077-0000 20-16-418-007-0000 20-16-418-007-0000 20-16-4107-0000 20-16-407-020-0000 20-16-407-020-0000 | 615 E 63RD ST 5743 S PRAIRIE AVE 5800 S PRINCETON AVE 5831 S HALSTED ST 5839 S HALSTED ST 5529 S STEWART AVE 6125 S STEWART AVE 5756 S PERRY AVE 5814 S CALUMET AVE 5824 S LOWE AVE 5922 S PRINCETON AVE 341 W 59TH PL 6159 S PRINCETON AVE 5945 S PRINCETON AVE 326 W 60TH PL | Owned by City | | B3-3 RM-5 RS-3 C1-2 M1-2 RS-3 RS-3 M1-1 RM-5 RS-3 RS-3 RS-3 RS-3 RS-3 RS-3 | 20 WOODLAWN 20 WASHINGTON PARK 20 ENGLEWOOD 20 ENGLEWOOD 20 ENGLEWOOD 20 ENGLEWOOD 20 ENGLEWOOD 20 WASHINGTON PARK 20 WASHINGTON PARK 20 ENGLEWOOD | Unverified | | |
| 20-22-204-004-0000 20-15-117-009-0000 20-16-110-009-0000 20-16-100-026-0000 20-16-120-008-0000 20-16-120-008-0000 20-16-219-043-0000 20-16-219-043-0000 20-16-219-043-0000 20-16-400-035-0000 20-16-400-035-0000 20-16-408-0000 20-16-418-007-0000 20-16-403-004-0000 20-16-403-004-0000 20-16-413-019-0000 | 615 E 63RD ST 5743 S PRAIRIE AVE 5800 S PRINCETON AVE 5631 S HALSTED ST 5839 S HALSTED ST 5839 S TALSMART AVE 6125 S STEWART AVE 6125 S STEWART AVE 5756 S PERRY AVE 5814 S CALUMET AVE 5634 S LOWE AVE 5922 S PRINCETON AVE 341 W 591H PL 6159 S PRINCETON AVE 5945 S PRINCETON AVE 5945 S PRINCETON AVE 5945 S PRINCETON AVE 5945 S PRINCETON AVE 5364 W 60TH PL 6110 S LANGLEY AVE | Owned by City | - - - - | B3-3 RM-5 RS-3 C1-2 RS-3 RS-3 RM-1 RM-5 RS-3 RS-3 RS-3 RS-3 RS-3 RS-3 RS-3 RS-3 | 20 WOODLAWN 20 WASHINGTON PARK 20 ENGLEWOOD 20 ENGLEWOOD 20 ENGLEWOOD 20 ENGLEWOOD 20 ENGLEWOOD 20 WASHINGTON PARK 20 WASHINGTON PARK 20 ENGLEWOOD | Unverified | | |
| 20-22-204-004-0000 20-15-117-009-0000 20-16-110-009-0000 20-16-100-026-0000 20-16-120-008-0000 20-16-120-0010 20-16-120-0010 20-16-120-0010 20-16-120-0010 20-16-120-0010 20-16-120-0010 20-16-120-0010 20-16-102-007-0000 20-16-400-035-0000 20-16-403-004-0000 20-16-403-004-0000 20-16-413-019-0000 20-15-413-019-0000 20-15-413-019-0000 | 615 E 63RD ST 5743 S PRAIRIE AVE 5800 S PRINCETON AVE 5631 S HALSTED ST 5839 S HALSTED ST 5839 S TEWART AVE 6125 S STEWART AVE 6125 S STEWART AVE 5756 S PERRY AVE 5814 S CALUMET AVE 5634 S LOWE AVE 5922 S PRINCETON AVE 341 W 59TH PL 6159 S PRINCETON AVE 5945 S PRINCETON AVE 5945 S PRINCETON AVE 5946 S PRINCETON AVE | Owned by City | | B3-3 RM-5 RS-3 C1-2 M1-2 RS-3 RS-3 RS-3 RS-3 RS-3 RS-3 RS-3 RS-3 | 20 WOODLAWN 20 WASHINGTON PARK 20 ENGLEWOOD 20 ENGLEWOOD 20 ENGLEWOOD 20 ENGLEWOOD 20 ENGLEWOOD 20 WASHINGTON PARK 20 WASHINGTON PARK 20 WASHINGTON PARK 20 ENGLEWOOD | Unverified | | - |
| 20-22-204-004-0000 20-15-117-009-0000 20-16-116-042-0000 20-16-100-026-0000 20-16-120-008-0000 20-16-120-008-0000 20-16-415-012-0000 20-16-415-012-0000 20-16-415-012-0000 20-16-4102-097-0000 20-16-4102-095-0000 20-16-418-007-0000 20-16-418-007-0000 20-16-413-019-0000 20-15-413-019-0000 20-15-413-019-0000 20-15-413-019-0000 20-15-413-019-0000 | 615 E 63RD ST 5743 S PRAIRIE AVE 5800 S PRINCETON AVE 5631 S HALSTED ST 5839 S HALSTED ST 5529 S STEWART AVE 5125 S STEWART AVE 5756 S PERRY AVE 5814 S CALUMET AVE 5824 S LOWE AVE 5922 S PRINCETON AVE 341 W 59TH PL 6159 S PRINCETON AVE 326 W 60TH PL 6110 S LANGLEY AVE 652 E 63RD ST 330 W 59TH PL | Owned by City | | B3-3 RM-5 RS-3 RS-3 RS-3 M1-1 RM-5 RS-3 RS-3 RS-3 RS-3 RS-3 RS-3 RS-3 RS-3 | 20 WOODLAWN 20 WASHINGTON PARK 20 ENGLEWOOD 20 ENGLEWOOD 20 ENGLEWOOD 20 ENGLEWOOD 20 ENGLEWOOD 20 WASHINGTON PARK 20 ENGLEWOOD | Unverified | | - |
| 20-22-204-004-0000 20-15-117-009-0000 20-16-116-042-0000 20-16-100-026-0000 20-16-120-008-0000 20-16-120-008-0000 20-16-415-012-0000 20-16-415-012-0000 20-16-415-012-0000 20-16-4102-097-0000 20-16-4102-095-0000 20-16-418-007-0000 20-16-418-007-0000 20-16-413-019-0000 20-15-413-019-0000 20-15-413-019-0000 20-15-413-019-0000 20-15-413-019-0000 | 615 E 63RD ST 5743 S PRAIRIE AVE 5800 S PRINCETON AVE 5631 S HALSTED ST 5839 S HALSTED ST 5839 S TEWART AVE 6125 S STEWART AVE 6125 S STEWART AVE 5756 S PERRY AVE 5814 S CALUMET AVE 5634 S LOWE AVE 5922 S PRINCETON AVE 341 W 59TH PL 6159 S PRINCETON AVE 5945 S PRINCETON AVE 5945 S PRINCETON AVE 5946 S PRINCETON AVE | Owned by City | | B3-3 RM-5 RS-3 C1-2 M1-2 RS-3 RS-3 RS-3 RS-3 RS-3 RS-3 RS-3 RS-3 | 20 WOODLAWN 20 WASHINGTON PARK 20 ENGLEWOOD 20 ENGLEWOOD 20 ENGLEWOOD 20 ENGLEWOOD 20 ENGLEWOOD 20 WASHINGTON PARK 20 WASHINGTON PARK 20 WASHINGTON PARK 20 ENGLEWOOD | Unverified | | - |
| 20-22-204-004-0000 20-15-117-009-0000 20-16-110-009-0000 20-16-100-026-0000 20-16-120-008-0000 20-16-120-008-0000 20-16-219-043-0000 20-16-219-043-0000 20-16-219-043-0000 20-16-403-0000 20-16-403-0000 20-16-403-0000 20-16-403-004-0000 20-16-431-019-0000 20-16-431-019-0000 20-15-431-019-0000 20-15-431-019-0000 20-16-431-019-0000 20-16-431-019-0000 20-16-431-019-0000 20-16-431-019-0000 20-16-431-019-0000 20-16-431-019-0000 20-16-431-019-0000 | 615 E 63RD ST 5743 S PRAIRIE AVE 5800 S PRINCETON AVE 5631 S HALSTED ST 5839 S HALSTED ST 5529 S STEWART AVE 5125 S STEWART AVE 5756 S PERRY AVE 5814 S CALUMET AVE 5824 S LOWE AVE 5922 S PRINCETON AVE 341 W 59TH PL 6159 S PRINCETON AVE 326 W 60TH PL 6110 S LANGLEY AVE 652 E 63RD ST 330 W 59TH PL | Owned by City | | B3-3 RM-5 RS-3 RS-3 RS-3 M1-1 RM-5 RS-3 RS-3 RS-3 RS-3 RS-3 RS-3 RS-3 RS-3 | 20 WOODLAWN 20 WASHINGTON PARK 20 ENGLEWOOD 20 ENGLEWOOD 20 ENGLEWOOD 20 ENGLEWOOD 20 ENGLEWOOD 20 WASHINGTON PARK 20 ENGLEWOOD | Unverified | | - |
| 20-22-204-004-0000 20-15-117-009-0000 20-16-117-009-0000 20-16-100-026-0000 20-16-120-008-0000 20-16-120-008-0000 20-16-120-008-0000 20-16-129-004-0000 20-16-129-004-0000 20-16-129-007-0000 20-16-102-007-0000 20-16-402-005-0000 20-16-407-0000 20-16-407-0000 20-16-407-0000 20-16-407-0000 20-16-400-0000 20-16-400-0000 20-16-400-0000 20-16-400-0000 20-16-400-0000 20-16-400-0000 20-18-12-001-0000 20-08-124-001-0000 | 615 E 63RD ST 5743 S PRAIRIE AVE 5800 S PRINCETON AVE 5631 S HALSTED ST 5839 S HALSTED ST 5839 S THAWART AVE 6125 S STEWART AVE 6125 S STEWART AVE 5756 S PERRY AVE 5814 S CALUMET AVE 5634 S LOWE AVE 5922 S PRINCETON AVE 341 W 59TH P L 6159 S PRINCETON AVE 5945 S PRINCETON AVE 5945 S PRINCETON AVE 5945 S PRINCETON AVE 5945 S PRINCETON AVE 5045 C SARD ST 330 W 59TH P L 5001 S ASHLAND AVE | Owned by City | | B3-3 RM-5 RS-3 RS-3 C1-2 M1-2 RS-3 M1-1 RM-5 RS-3 RS-3 RS-3 RS-3 RS-3 RS-3 RS-3 RS-3 | 20 WOODLAWN 20 WASHINGTON PARK 20 ENGLEWOOD 20 ENGLEWOOD 20 ENGLEWOOD 20 ENGLEWOOD 20 ENGLEWOOD 20 WASHINGTON PARK 20 WASHINGTON PARK 20 ENGLEWOOD 20 WOODLAWN 20 WOODLAWN 20 ROBEWOOD 20 ENGLEWOOD 20 ENGLEWOOD | Unverified | | - |
| 20-22-204-004-0000 20-15-117-009-0000 20-16-117-009-0000 20-16-100-026-0000 20-16-120-008-0000 20-16-120-008-0000 20-16-120-008-0000 20-16-415-012-0000 20-16-415-012-0000 20-16-412-017-0000 20-16-400-035-0000 20-16-400-035-0000 20-16-418-007-0000 20-16-418-007-0000 20-16-418-007-0000 20-16-418-007-0000 20-15-413-019-0000 20-15-413-019-0000 20-15-421-031-0000 20-16-421-001-0000 20-08-124-001-0000 20-08-124-001-0000 20-08-124-001-0000 | 615 E 63RD ST 5743 S PRAIRIE AVE 5800 S PRINCETON AVE 5631 S HALSTED ST 5839 S HALSTED ST 5529 S STEWART AVE 6125 S STEWART AVE 5756 S PERRY AVE 5814 S CALUMET AVE 5824 S LOWE AVE 5922 S PRINCETON AVE 341 W 59TH PL 6159 S PRINCETON AVE 326 W 60TH PL 6110 S LANGLEY AVE 652 E 63RD ST 330 W 59TH PL 5001 S ASHLAND AVE 5049 S ASHLAND AVE 5049 S ASHLAND AVE | Owned by City | | B3-3 RM-5 RS-3 C1-2 M1-2 RS-3 RS-3 RM-1 RM-5 RS-3 RS-3 RS-3 RS-3 RS-3 RS-3 RS-3 RS-3 | 20 WOODLAWN 20 WASHINGTON PARK 20 ENGLEWOOD 20 ENGLEWOOD 20 ENGLEWOOD 20 ENGLEWOOD 20 ENGLEWOOD 20 ENGLEWOOD 20 WASHINGTON PARK 20 ENGLEWOOD 20 WOODLAWN 20 WOODLAWN 20 ENGLEWOOD 20 NEW CITY 20 NEW CITY | Unverified | | - |
| 20-22-204-004-0000 20-15-117-009-0000 20-16-110-009-0000 20-16-100-026-0000 20-16-120-008-0000 20-16-120-008-0000 20-16-219-003-0000 20-16-219-003-0000 20-16-219-003-0000 20-16-419-007-0000 20-16-400-035-0000 20-16-400-035-0000 20-16-403-004-0000 20-16-418-007-0000 20-16-431-019-0000 20-15-431-019-0000 20-15-421-031-0000 20-15-421-031-0000 20-18-421-031-0000 20-08-124-001-0000 20-08-124-001-0000 20-08-124-001-0000 20-08-125-001-0000 20-08-125-001-0000 | 615 E 63RD ST 5743 S PRAIRIE AVE 5800 S PRINCETON AVE 5631 S HALSTED ST 5839 S HALSTED ST 5839 S THAWART AVE 6125 S STEWART AVE 6125 S STEWART AVE 6125 S STEWART AVE 5756 S PERRY AVE 5814 S CALUMET AVE 5634 S LOWE AVE 5922 S PRINCETON AVE 341 W 59TH P L 6159 S PRINCETON AVE 5945 S PRINCETON AVE 236 W 60TH P L 6110 S LANGLEY AVE 652 E 63RD ST 330 W 59TH P L 5001 S ASHLAND AVE 5049 S ASHLAND AVE 5144 W 515T ST 4951 S HALSTED ST | Owned by City | | B3-3 RM-5 RS-3 C1-2 M1-2 RS-3 RS-3 RS-3 RS-3 RS-3 RS-3 RS-3 RS-3 RS-3 RS-3 RS-3 RS-3 RS-3 RS-3 RS-3 RS-3 RS-3 RS-3 RS-3 RS-3 RS-3 RS-3 RS-3 RS-3 RS-3 RS-3 RS-3 RS-3 RS-3 RS-3 RS-3 RS-3 RS-3 RS-3 RS-3 RS-3 RS-3 RS-3 RS-3 RS-3 RS-3 RS-3 RS-3 RS-3 RS-3 RS-3 RS-3 RS-3 RS-3 RS-3 RS-3 RS-3 RS-3 RS-3 RS-3 RS-3 RS-3 RS-3 RS-3 RS-3 RS-3 RS-3 RS-3 RS-3 RS-3 RS-3 RS-3 RS-3 RS-3 RS-3 RS-3 RS-3 RS-3 RS-3 RS-3 RS-3 RS-3 RS-3 RS-3 RS-3 RS-3 RS-3 RS-3 RS-3 RS-3 RS-3 RS-3 RS-3 RS-3 RS-3 RS-3 RS-3 RS-3 RS-3 RS-3 RS-3 RS-3 RS-3 RS-3 RS-3 RS-3 RS-3 RS-3 RS-3 RS-3 RS-3 RS-3 RS-3 RS-3 RS-3 RS-3 RS-3 RS-3 RS-3 RS-3 RS-3 RS-3 RS-3 RS-3 RS-3 RS-3 RS-3 RS-3 RS-3 RS-3 RS-3 RS-3 RS-3 RS-3 RS-3 RS-3 RS-3 RS-3 RS-3 RS-3 RS-3 RS-3 RS-3 RS-3 RS-3 RS-3 RS-3 RS-3 RS-3 RS-3 RS-3 RS-3 RS-3 RS-3 RS-3 RS-3 RS-3 RS-3 RS-3 RS-3 RS-3 RS-3 RS-3 RS-3 RS-3 RS-3 RS-3 RS-3 RS-3 RS-3 RS-3 RS-3 RS-3 RS-3 RS-3 RS-3 RS-3 RS-3 RS-3 RS-3 RS-3 RS-3 RS-3 RS-3 RS-3 RS-3 RS-3 RS-3 RS-3 RS-3 RS-3 RS-3 RS-3 RS-3 RS-3 RS-3 RS-3 RS-3 RS-3 RS-3 RS-3 RS-3 RS-3 RS-3 RS-3 RS-3 RS-3 RS-3 RS-3 RS-3 RS-3 RS-3 RS-3 RS-3 RS-3 RS-3 RS-3 RS-3 RS-3 RS-3 RS-3 RS-3 RS-3 RS-3 RS-3 RS-3 RS-3 RS-3 RS-3 RS-3 RS-3 RS-3 RS-3 RS-3 RS-3 RS-3 RS-3 RS-3 RS-3 RS-3 RS-3 RS-3 RS-3 RS-3 RS-3 RS-3 RS-3 RS-3 RS-3 RS-3 RS-3 RS-3 RS-3 RS-3 RS-3 RS-3 RS-3 RS-3 RS-3 RS-3 RS-3 RS-3 RS-3 RS-3 RS-3 RS-3 RS-3 RS-3 RS-3 RS-3 RS-3 RS-3 RS-3 RS-3 RS-3 RS-3 RS-3 RS-3 RS-3 RS-3 RS-3 RS-3 RS-3 RS-3 RS-3 RS-3 RS-3 RS-3 RS-3 RS-3 RS-3 RS-3 RS-3 RS-3 RS-3 RS-3 RS-3 RS-3 RS-3 RS-3 RS-3 RS-3 RS-3 RS-3 RS-3 RS-3 RS-3 RS-3 RS-3 RS-3 RS-3 RS-3 RS-3 RS-3 RS-3 RS-3 RS-3 RS-3 RS-3 RS-3 RS-3 RS-3 RS-3 RS-3 RS-3 RS-3 RS-3 RS-3 RS-3 RS-3 RS-3 RS-3 RS-3 RS-3 RS-3 RS-3 RS-3 RS-3 RS-3 RS-3 RS-3 | 20 WOODLAWN 20 WASHINGTON PARK 20 ENGLEWOOD 20 ENGLEWOOD 20 ENGLEWOOD 20 ENGLEWOOD 20 ENGLEWOOD 20 WASHINGTON PARK 20 WASHINGTON PARK 20 ENGLEWOOD 20 WOODLAWN 20 WOODLAWN 20 WOODLAWN 20 PNGEWOOD 20 NEW CITY 20 NEW CITY 20 NEW CITY | Unverified | | - |
| 20-22-204-004-0000 20-15-117-009-0000 20-16-110-0026-0000 20-16-120-008-0000 20-16-120-008-0000 20-16-120-008-0000 20-16-120-008-0000 20-16-129-043-0000 20-15-123-013-0000 20-16-129-077-0000 20-16-102-077-0000 20-16-408-007-0000 20-16-418-007-0000 20-16-418-007-0000 20-16-418-007-0000 20-16-418-007-0000 20-16-418-007-0000 20-16-418-007-0000 20-16-418-007-0000 20-16-418-009-0000 20-18-13-109-0000 20-18-13-109-0000 20-18-13-019-0000 20-18-13-019-0000 20-18-13-019-0000 20-08-124-011-0000 20-08-124-011-0000 20-08-121-041-0000 20-08-111-008-0000 20-08-111-008-0000 | 615 E 63RD ST 5743 S PRAIRIE AVE 5800 S PRINCETON AVE 5831 S HALSTED ST 5839 S HALSTED ST 5529 S STEWART AVE 6125 S STEWART AVE 5756 S PERRY AVE 5814 S CALUMET AVE 5824 S LOWE AVE 5922 S PRINCETON AVE 5941 W 59TH PL 6139 S PRINCETON AVE 326 W 60TH PL 6110 S LANGLEY AVE 652 E 63RD ST 330 W 59TH PL 5011 S ASHLAND AVE 5049 S ASHLAND AVE 5049 S ASHLAND AVE 5049 S ASHLAND AVE 5151 W 515T ST 4951 S HALSTED ST 4951 S HALSTED ST | Owned by City | | B3-3 RM-5 RS-3 C1-2 M1-2 RS-3 RS-3 RM-1 RM-5 RS-3 RS-3 RS-3 RS-3 RS-3 RS-3 RS-3 RS-3 | 20 WOODLAWN 20 WASHINGTON PARK 20 ENGLEWOOD 20 NEW CITY 20 NEW CITY 20 NEW CITY 20 NEW CITY | Unverified | | - |
| 20-22-204-004-0000 20-15-117-009-0000 20-16-117-009-0000 20-16-100-026-0000 20-16-120-008-0000 20-16-120-008-0000 20-16-129-004-0000 20-16-415-012-0000 20-16-415-012-0000 20-16-412-017-0000 20-16-4102-077-0000 20-16-4102-005-0000 20-16-418-007-0000 20-16-418-007-0000 20-16-418-007-0000 20-16-418-007-0000 20-15-413-019-0000 20-15-413-019-0000 20-15-421-031-0000 20-16-421-001-0000 20-08-124-001-0000 20-08-125-041-0000 20-08-125-041-0000 20-08-110-08-0000 20-08-110-06-0000 20-08-110-06-0000 20-08-110-06-0000 | 615 E 63RD ST 5743 S PRAIRIE AVE 5800 S PRINCETON AVE 5631 S HALSTED ST 5839 S HALSTED ST 5839 S TEWART AVE 6125 S STEWART AVE 5756 S PERRY AVE 5814 S CALUMET AVE 5834 S LOWE AVE 5922 S PRINCETON AVE 341 W 59TH PL 6159 S PRINCETON AVE 346 W 60TH PL 6110 S LANGLEY AVE 652 E 63RD ST 330 W 59TH PL 5001 S ASHLAND AVE 5049 S ASHLAND AVE 5049 S ASHLAND AVE 1514 W 515T ST 4951 S HALSTED ST 4952 S LOOMIS BLVD | Owned by City | | B3-3 RM-5 RS-3 C1-2 M1-2 RS-3 RS-3 RM-1 RM-5 RS-3 RS-3 RS-3 RS-3 RS-3 RS-3 RS-3 RS-3 | 20 WOODLAWN 20 WASHINGTON PARK 20 ENGLEWOOD 20 ENGLEWOOD 20 ENGLEWOOD 20 ENGLEWOOD 20 ENGLEWOOD 20 ENGLEWOOD 20 WASHINGTON PARK 20 ENGLEWOOD 20 WOODLAWN 20 WOODLAWN 20 WOODLAWN 20 WOODLAWN 20 WOODLAWN 20 ENGLEWOOD 20 NEW CITY 20 NEW CITY 20 NEW CITY 20 NEW CITY | Unverified | | - |
| 20-22-204-004-0000 20-15-117-009-0000 20-16-1107-009-0000 20-16-100-026-0000 20-16-120-008-0000 20-16-120-008-0000 20-16-120-008-0000 20-16-219-043-0000 20-16-219-043-0000 20-16-219-043-0000 20-16-400-035-0000 20-16-400-035-0000 20-16-403-004-0000 20-16-438-004-0000 20-16-438-004-0000 20-16-431-019-0000 20-15-421-031-0000 20-15-421-031-0000 20-16-401-0000 20-08-124-001-0000 20-08-124-001-0000 20-08-124-001-0000 20-08-124-001-0000 20-08-124-001-0000 20-08-124-001-0000 20-08-124-001-0000 20-08-124-001-0000 20-08-124-001-0000 20-08-124-001-0000 20-08-124-004-0000 20-08-124-004-0000 20-08-124-0000 20-08-124-0000 20-08-106-0000 20-08-106-0000 20-08-106-0000 20-08-106-0000 20-08-106-0000 | 615 E 63RD ST 5743 S PRAIRIE AVE 5800 S PRINCETON AVE 5631 S HALSTED ST 5839 S HALSTED ST 5839 S THAWART AVE 6125 S STEWART AVE 6125 S STEWART AVE 6125 S STEWART AVE 5756 S PERRY AVE 5844 S CALUMET AVE 5634 S LOWE AVE 5992 S PRINCETON AVE 391 W 5911 P L 6159 S PRINCETON AVE 3945 S PRINCETON AVE 326 W 6071 P L 6110 S LANGLEY AVE 652 E 63RD ST 330 W 5911 P L 5001 S ASHLAND AVE 5049 S ASHLAND AVE 5144 W 515T ST 4951 S HALSTED ST 4952 S LOOMIS BLVD 4757 S THROOP ST | Owned by City | | B3-3 RM-5 RS-3 C1-2 M1-2 RS-3 RS-3 RS-3 RS-3 RS-3 RS-3 RS-3 RS-3 RS-3 RS-3 RS-3 RS-3 RS-3 RS-3 RS-3 RS-3 RS-3 RS-3 RS-3 RS-3 RS-3 RS-3 RS-3 RS-3 RS-3 RS-3 RS-3 RS-3 RS-3 RS-3 RS-3 RS-3 RS-3 RS-3 RS-3 RS-3 RS-3 RS-3 RS-3 RS-3 RS-3 RS-3 RS-3 RS-3 RS-3 RS-3 RS-3 RS-3 RS-3 RS-3 RS-3 RS-3 RS-3 RS-3 RS-3 RS-3 RS-3 RS-3 RS-3 RS-3 RS-3 RS-3 RS-3 RS-3 RS-3 RS-3 RS-3 RS-3 RS-3 RS-3 RS-3 RS-3 RS-3 RS-3 RS-3 RS-3 RS-3 RS-3 RS-3 RS-3 RS-3 RS-3 RS-3 RS-3 RS-3 RS-3 RS-3 RS-3 RS-3 RS-3 RS-3 RS-3 RS-3 RS-3 RS-3 RS-3 RS-3 RS-3 RS-3 RS-3 RS-3 RS-3 RS-3 RS-3 RS-3 RS-3 RS-3 RS-3 RS-3 RS-3 RS-3 RS-3 RS-3 RS-3 RS-3 RS-3 RS-3 RS-3 RS-3 RS-3 RS-3 RS-3 RS-3 RS-3 RS-3 RS-3 RS-3 RS-3 RS-3 RS-3 RS-3 RS-3 RS-3 RS-3 RS-3 RS-3 RS-3 RS-3 RS-3 RS-3 RS-3 RS-3 RS-3 RS-3 RS-3 RS-3 RS-3 RS-3 RS-3 RS-3 RS-3 RS-3 RS-3 RS-3 RS-3 RS-3 RS-3 RS-3 RS-3 RS-3 RS-3 RS-3 RS-3 RS-3 RS-3 RS-3 RS-3 RS-3 RS-3 RS-3 RS-3 RS-3 RS-3 RS-3 RS-3 RS-3 RS-3 RS-3 RS-3 RS-3 RS-3 RS-3 RS-3 RS-3 RS-3 RS-3 RS-3 RS-3 RS-3 RS-3 RS-3 RS-3 RS-3 RS-3 RS-3 RS-3 RS-3 RS-3 RS-3 RS-3 RS-3 RS-3 RS-3 RS-3 RS-3 RS-3 RS-3 RS-3 RS-3 RS-3 RS-3 RS-3 RS-3 RS-3 RS-3 RS-3 RS-3 RS-3 RS-3 RS-3 RS-3 RS-3 RS-3 RS-3 RS-3 RS-3 RS-3 RS-3 RS-3 RS-3 RS-3 RS-3 RS-3 RS-3 RS-3 RS-3 RS-3 RS-3 RS-3 RS-3 RS-3 RS-3 RS-3 RS-3 RS-3 RS-3 RS-3 RS-3 RS-3 RS-3 RS-3 RS-3 RS-3 RS-3 RS-3 RS-3 RS-3 RS-3 RS-3 RS-3 RS-3 RS-3 RS-3 RS-3 RS-3 RS-3 RS-3 RS-3 RS-3 RS-3 RS-3 RS-3 RS-3 RS-3 RS-3 RS-3 RS-3 RS-3 RS-3 RS-3 RS-3 RS-3 RS-3 RS-3 RS-3 RS-3 RS-3 RS-3 RS-3 RS-3 RS-3 RS-3 RS-3 RS-3 RS-3 RS-3 RS-3 RS-3 RS-3 RS-3 RS-3 RS-3 RS-3 RS-3 RS-3 RS-3 RS-3 RS-3 RS-3 RS-3 RS-3 RS-3 RS-3 RS-3 RS-3 RS-3 RS-3 RS-3 RS-3 RS-3 RS-3 RS-3 RS-3 RS-3 RS-3 RS-3 RS-3 RS-3 RS-3 RS-3 RS-3 RS-3 RS-3 RS-3 RS-3 RS-3 | 20 WOODLAWN 20 WASHINGTON PARK 20 ENGLEWOOD 20 ENGLEWOOD 20 ENGLEWOOD 20 ENGLEWOOD 20 ENGLEWOOD 20 WASHINGTON PARK 20 WASHINGTON PARK 20 ENGLEWOOD 20 WOODLAWN 20 WOODLAWN 20 WOODLAWN 20 WOODLAWN 20 POOLOWING 20 ENGLEWOOD 20 NEW CITY | Unverified | | - |
| 20-22-204-004-0000 20-15-117-009-0000 20-16-1107-009-0000 20-16-100-026-0000 20-16-120-008-0000 20-16-120-008-0000 20-16-120-008-0000 20-16-219-043-0000 20-16-219-043-0000 20-16-219-043-0000 20-16-400-035-0000 20-16-400-035-0000 20-16-403-004-0000 20-16-438-004-0000 20-16-438-004-0000 20-16-431-019-0000 20-15-421-031-0000 20-15-421-031-0000 20-16-401-0000 20-08-124-001-0000 20-08-124-001-0000 20-08-124-001-0000 20-08-124-001-0000 20-08-124-001-0000 20-08-124-001-0000 20-08-124-001-0000 20-08-124-001-0000 20-08-124-001-0000 20-08-124-001-0000 20-08-124-004-0000 20-08-124-004-0000 20-08-124-0000 20-08-124-0000 20-08-106-0000 20-08-106-0000 20-08-106-0000 20-08-106-0000 20-08-106-0000 | 615 E 63RD ST 5743 S PRAIRIE AVE 5800 S PRINCETON AVE 5631 S HALSTED ST 5839 S HALSTED ST 5839 S TEWART AVE 6125 S STEWART AVE 5756 S PERRY AVE 5814 S CALUMET AVE 5834 S LOWE AVE 5922 S PRINCETON AVE 341 W 59TH PL 6159 S PRINCETON AVE 346 W 60TH PL 6110 S LANGLEY AVE 652 E 63RD ST 330 W 59TH PL 5001 S ASHLAND AVE 5049 S ASHLAND AVE 5049 S ASHLAND AVE 1514 W 515T ST 4951 S HALSTED ST 4952 S LOOMIS BLVD | Owned by City | | B3-3 RM-5 RS-3 C1-2 M1-2 RS-3 RS-3 RM-1 RM-5 RS-3 RS-3 RS-3 RS-3 RS-3 RS-3 RS-3 RS-3 | 20 WOODLAWN 20 WASHINGTON PARK 20 ENGLEWOOD 20 ENGLEWOOD 20 ENGLEWOOD 20 ENGLEWOOD 20 ENGLEWOOD 20 ENGLEWOOD 20 WASHINGTON PARK 20 ENGLEWOOD 20 WOODLAWN 20 WOODLAWN 20 WOODLAWN 20 WOODLAWN 20 WOODLAWN 20 ENGLEWOOD 20 NEW CITY 20 NEW CITY 20 NEW CITY 20 NEW CITY | Unverified | | - |
| 20-22-204-004-0000 20-15-117-009-0000 20-16-110-0026-0000 20-16-100-026-0000 20-16-120-008-0000 20-16-120-008-0000 20-16-120-008-0000 20-16-415-012-0000 20-16-415-012-0000 20-16-129-043-0000 20-16-129-043-0000 20-16-102-077-0000 20-16-418-007-0000 20-16-418-007-0000 20-16-418-007-0000 20-16-418-007-0000 20-16-418-007-0000 20-16-418-007-0000 20-16-418-007-0000 20-16-418-007-0000 20-16-418-001-0000 20-16-400-019-0000 20-16-400-019-0000 20-08-124-001-0000 20-08-124-001-0000 20-08-121-046-0000 20-08-121-046-0000 20-08-111-008-0000 20-08-111-008-0000 20-08-110-001-0000 20-08-110-001-0000 20-08-106-042-0000 20-08-106-042-0000 20-08-106-042-0000 20-08-106-042-0000 20-08-106-042-0000 20-08-106-042-0000 20-08-106-042-0000 20-08-106-042-0000 20-08-106-042-0000 20-08-106-042-0000 | 615 E 63RD ST 5743 S PRAIRIE AVE 5800 S PRINCETON AVE 5631 S HALSTED ST 5839 S HALSTED ST 5839 S THAWART AVE 6125 S STEWART AVE 6125 S STEWART AVE 6125 S STEWART AVE 5756 S PERRY AVE 5844 S CALUMET AVE 5634 S LOWE AVE 5992 S PRINCETON AVE 391 W 5911 P L 6159 S PRINCETON AVE 3945 S PRINCETON AVE 326 W 6071 P L 6110 S LANGLEY AVE 652 E 63RD ST 330 W 5911 P L 5001 S ASHLAND AVE 5049 S ASHLAND AVE 5144 W 515T ST 4951 S HALSTED ST 4952 S LOOMIS BLVD 4757 S THROOP ST | Owned by City | | B3-3 RM-5 RS-3 C1-2 M1-2 RS-3 RS-3 RS-3 RS-3 RS-3 RS-3 RS-3 RS-3 RS-3 RS-3 RS-3 RS-3 RS-3 RS-3 RS-3 RS-3 RS-3 RS-3 RS-3 RS-3 RS-3 RS-3 RS-3 RS-3 RS-3 RS-3 RS-3 RS-3 RS-3 RS-3 RS-3 RS-3 RS-3 RS-3 RS-3 RS-3 RS-3 RS-3 RS-3 RS-3 RS-3 RS-3 RS-3 RS-3 RS-3 RS-3 RS-3 RS-3 RS-3 RS-3 RS-3 RS-3 RS-3 RS-3 RS-3 RS-3 RS-3 RS-3 RS-3 RS-3 RS-3 RS-3 RS-3 RS-3 RS-3 RS-3 RS-3 RS-3 RS-3 RS-3 RS-3 RS-3 RS-3 RS-3 RS-3 RS-3 RS-3 RS-3 RS-3 RS-3 RS-3 RS-3 RS-3 RS-3 RS-3 RS-3 RS-3 RS-3 RS-3 RS-3 RS-3 RS-3 RS-3 RS-3 RS-3 RS-3 RS-3 RS-3 RS-3 RS-3 RS-3 RS-3 RS-3 RS-3 RS-3 RS-3 RS-3 RS-3 RS-3 RS-3 RS-3 RS-3 RS-3 RS-3 RS-3 RS-3 RS-3 RS-3 RS-3 RS-3 RS-3 RS-3 RS-3 RS-3 RS-3 RS-3 RS-3 RS-3 RS-3 RS-3 RS-3 RS-3 RS-3 RS-3 RS-3 RS-3 RS-3 RS-3 RS-3 RS-3 RS-3 RS-3 RS-3 RS-3 RS-3 RS-3 RS-3 RS-3 RS-3 RS-3 RS-3 RS-3 RS-3 RS-3 RS-3 RS-3 RS-3 RS-3 RS-3 RS-3 RS-3 RS-3 RS-3 RS-3 RS-3 RS-3 RS-3 RS-3 RS-3 RS-3 RS-3 RS-3 RS-3 RS-3 RS-3 RS-3 RS-3 RS-3 RS-3 RS-3 RS-3 RS-3 RS-3 RS-3 RS-3 RS-3 RS-3 RS-3 RS-3 RS-3 RS-3 RS-3 RS-3 RS-3 RS-3 RS-3 RS-3 RS-3 RS-3 RS-3 RS-3 RS-3 RS-3 RS-3 RS-3 RS-3 RS-3 RS-3 RS-3 RS-3 RS-3 RS-3 RS-3 RS-3 RS-3 RS-3 RS-3 RS-3 RS-3 RS-3 RS-3 RS-3 RS-3 RS-3 RS-3 RS-3 RS-3 RS-3 RS-3 RS-3 RS-3 RS-3 RS-3 RS-3 RS-3 RS-3 RS-3 RS-3 RS-3 RS-3 RS-3 RS-3 RS-3 RS-3 RS-3 RS-3 RS-3 RS-3 RS-3 RS-3 RS-3 RS-3 RS-3 RS-3 RS-3 RS-3 RS-3 RS-3 RS-3 RS-3 RS-3 RS-3 RS-3 RS-3 RS-3 RS-3 RS-3 RS-3 RS-3 RS-3 RS-3 RS-3 RS-3 RS-3 RS-3 RS-3 RS-3 RS-3 RS-3 RS-3 RS-3 RS-3 RS-3 RS-3 RS-3 RS-3 RS-3 RS-3 RS-3 RS-3 RS-3 RS-3 RS-3 RS-3 RS-3 RS-3 RS-3 RS-3 RS-3 RS-3 RS-3 RS-3 RS-3 RS-3 RS-3 RS-3 RS-3 RS-3 RS-3 RS-3 RS-3 RS-3 RS-3 RS-3 RS-3 RS-3 RS-3 RS-3 RS-3 RS-3 RS-3 RS-3 RS-3 RS-3 RS-3 RS-3 RS-3 RS-3 RS-3 RS-3 RS-3 RS-3 RS-3 RS-3 RS-3 RS-3 | 20 WOODLAWN 20 WASHINGTON PARK 20 ENGLEWOOD 20 ENGLEWOOD 20 ENGLEWOOD 20 ENGLEWOOD 20 ENGLEWOOD 20 WASHINGTON PARK 20 WASHINGTON PARK 20 ENGLEWOOD 20 WOODLAWN 20 WOODLAWN 20 WOODLAWN 20 WOODLAWN 20 POOLOWING 20 ENGLEWOOD 20 NEW CITY | Unverified | | - |
| 20-22-204-004-0000 20-15-117-009-0000 20-16-116-042-0000 20-16-100-026-0000 20-16-120-008-0000 20-16-120-008-0000 20-16-120-008-0000 20-16-120-011-0000 20-16-121-0010 20-16-102-017-0000 20-16-102-017-0000 20-16-102-017-0000 20-16-400-035-0000 20-16-418-007-0000 20-16-418-007-0000 20-16-418-007-0000 20-15-413-019-0000 20-15-413-019-0000 20-15-421-031-0000 20-16-400-019-0000 20-08-124-001-0000 20-08-124-001-0000 20-08-124-001-0000 20-08-121-046-0000 20-08-131-008-0000 20-08-131-008-0000 20-08-131-008-0000 20-08-131-0010000 20-08-131-0010000 20-08-131-0010000 20-08-131-0010000 20-08-131-0010000 20-08-131-0010000 20-08-131-0010000 20-08-131-0010000 20-08-131-0010000 20-08-131-0010000 20-08-131-0010000 20-08-131-0010000 | 615 E 63RD ST 5743 S PRAIRIE AVE 5800 S PRINCETON AVE 5831 S HALSTED ST 5839 S HALSTED ST 5529 S STEWART AVE 6125 S STEWART AVE 5756 S PERRY AVE 5814 S CALUMET AVE 5924 S PRINCETON AVE 5922 S PRINCETON AVE 5924 S PRINCETON AVE 341 W 59TH PL 6139 S PRINCETON AVE 326 W 60TH PL 6110 S LANGLEY AVE 626 E 63RD ST 330 W 59TH PL 5010 S ASHLAND AVE 5049 S ASHLAND BALSTED ST 4952 S LOOMIS BILD 4757 S THROOP ST 1222 W 52ND ST 5221 S ABERDEEN ST | Owned by City | | B3-3 RM-5 RS-3 C1-2 M1-2 RS-3 RS-3 RM-1 RM-5 RS-3 RS-3 RS-3 RS-3 RS-3 RS-3 RS-3 RS-3 RS-3 RS-3 RS-3 RS-3 RS-3 RS-3 RS-3 RS-3 RS-3 RS-3 RS-3 RS-3 RS-3 RS-3 RS-3 RS-3 RS-3 RS-3 RS-3 RS-3 RS-3 RS-3 RS-3 RS-3 RS-3 RS-3 RS-3 RS-3 RS-3 RS-3 RS-3 RS-3 RS-3 RS-3 RS-3 RS-3 RS-3 RS-3 RS-3 RS-3 RS-3 RS-3 RS-3 RS-3 RS-3 RS-3 RS-3 RS-3 RS-3 RS-3 RS-3 RS-3 RS-3 RS-3 RS-3 RS-3 RS-3 RS-3 RS-3 RS-3 RS-3 RS-3 RS-3 RS-3 RS-3 RS-3 RS-3 RS-3 RS-3 RS-3 RS-3 RS-3 RS-3 RS-3 RS-3 RS-3 RS-3 RS-3 RS-3 RS-3 RS-3 RS-3 RS-3 RS-3 RS-3 RS-3 RS-3 RS-3 RS-3 RS-3 RS-3 RS-3 RS-3 RS-3 RS-3 RS-3 RS-3 RS-3 RS-3 RS-3 RS-3 RS-3 RS-3 RS-3 RS-3 RS-3 RS-3 RS-3 RS-3 RS-3 RS-3 RS-3 RS-3 RS-3 RS-3 RS-3 RS-3 RS-3 RS-4 RS-4 RS-4 RS-5 RS-5 RS-6 RS-6 RS-6 RS-6 RS-6 RS-6 RS-6 RS-6 RS-6 RS-6 RS-6 RS-6 RS-6 RS-6 RS-6 RS-6 RS-6 RS-6 RS-6 RS-6 RS-6 RS-6 RS-6 RS-6 RS-6 RS-6 RS-6 RS-6 RS-6 RS-6 RS-6 RS-6 RS-6 RS-6 RS-6 RS-6 RS-6 RS-6 RS-6 RS-6 RS-6 RS-6 RS-6 RS-6 RS-6 RS-6 RS-6 RS-6 RS-6 RS-6 RS-6 RS-6 RS-6 RS-6 RS-6 RS-6 RS-6 RS-6 RS-6 RS-6 RS-6 RS-6 RS-6 RS-6 RS-6 RS-6 RS-6 RS-6 RS-6 RS-6 RS-6 RS-6 RS-6 RS-6 RS-6 RS-6 RS-6 RS-6 RS-6 RS-6 RS-6 RS-6 RS-6 RS-6 RS-6 RS-6 RS-6 RS-6 RS-6 RS-6 RS-6 RS-6 RS-6 RS-6 RS-6 RS-6 RS-6 RS-6 RS-6 RS-6 RS-6 RS-6 RS-6 RS-6 RS-6 RS-6 RS-6 RS-6 RS-6 RS-6 RS-6 RS-6 RS-6 RS-6 RS-6 RS-6 RS-6 RS-6 RS-6 RS-6 RS-6 RS-6 RS-6 RS-6 RS-6 RS-6 RS-6 RS-6 RS-6 RS-6 RS-6 RS-6 RS-6 RS-6 RS-6 RS-6 RS-6 RS-6 RS-6 RS-6 RS-6 RS-6 RS-6 RS-6 RS-6 RS-6 RS-6 RS-6 RS-6 RS-6 RS-6 RS-6 RS-6 RS-6 RS-6 RS-6 RS-6 RS-6 RS-6 RS-6 RS-6 RS-6 RS-6 RS-6 RS-6 RS-6 RS-6 RS-6 RS-6 RS-6 RS-6 RS-6 RS-6 RS-6 RS-6 RS-6 RS-6 RS-6 RS-6 RS-6 RS-6 RS-6 RS-6 RS-6 RS-6 RS-6 RS-6 RS-6 RS-6 RS-6 RS-6 RS-6 RS-6 RS-6 RS-6 RS-6 RS-6 RS-6 RS-6 RS-6 RS-6 | 20 WOODLAWN 20 WASHINGTON PARK 20 ENGLEWOOD 20 WOODLAWN 20 ENGLEWOOD 20 NEW CITY | Unverified | | - |
| 20-22-204-004-0000 20-15-117-009-0000 20-16-1107-009-0000 20-16-100-026-0000 20-16-120-008-0000 20-16-120-008-0000 20-16-120-008-0000 20-16-219-043-0000 20-16-219-043-0000 20-16-219-043-0000 20-16-400-035-0000 20-16-400-035-0000 20-16-403-004-0000 20-16-433-004-0000 20-16-433-004-0000 20-16-433-004-0000 20-15-431-019-0000 20-15-421-031-0000 20-15-421-031-0000 20-15-421-031-0000 20-08-124-001-0000 20-08-124-001-0000 20-08-124-001-0000 20-08-124-001-0000 20-08-124-001-0000 20-08-124-001-0000 20-08-124-001-0000 20-08-124-001-0000 20-08-110-0000 20-08-110-0000 20-08-110-0000 20-08-110-0000 20-08-110-0000 20-08-110-0000 20-08-110-0000000 20-08-110-009-0000 20-08-110-009-0000 20-08-110-009-0000 20-08-110-009-0000 20-08-110-009-0000 20-08-110-009-0000 20-08-110-002-0000 | 615 E 63RD ST 5743 S PRAIRIE AVE 5800 S PRINCETON AVE 5631 S HALSTED ST 5839 S HALSTED ST 5839 S HALSTED ST 5839 S FLAWART AVE 6125 S STEWART AVE 6125 S STEWART AVE 6125 S STEWART AVE 5756 S PERRY AVE 8814 S CALUMET AVE 5634 S LOWE AVE 5932 S PRINCETON AVE 341 W S9TH P L 6159 S PRINCETON AVE 3945 S PRINCETON AVE 3945 S PRINCETON AVE 5945 S PRINCETON AVE 632 E 63RD ST 330 W 59TH P L 6110 S LANGLEY AVE 652 E 63RD ST 330 W 59TH P L 5001 S ASHLAND AVE 5049 S ASHLAND AVE 5131 W 515T ST 4951 S HALSTED ST 4952 S LOOMIS BLVD 4757 S THROOP ST 1222 W 52ND ST 5221 S ABERDEEN ST 5221 S ABERDEEN ST 5221 S ABERDEEN ST 5325 S S MAY ST | Owned by City | | B3-3 RM-5 RS-3 C1-2 M1-2 RS-3 RS-3 RS-3 RS-3 RS-3 RS-3 RS-3 RS-3 RS-3 RS-3 RS-3 RS-3 RS-3 RS-3 RS-3 RS-3 RS-3 RS-3 RS-3 RS-3 RS-3 RS-3 RS-3 RS-3 RS-3 RS-3 RS-3 RS-3 RS-3 RS-3 RS-3 RS-3 RS-3 RS-3 RS-3 RS-3 RS-3 RS-3 RS-3 RS-3 RS-3 RS-3 RS-3 RS-3 RS-3 RS-3 RS-3 RS-3 RS-3 RS-3 RS-3 RS-3 RS-3 RS-3 RS-3 RS-3 RS-3 RS-3 RS-3 RS-3 RS-3 RS-3 RS-3 RS-3 RS-3 RS-3 RS-3 RS-3 RS-3 RS-3 RS-3 RS-3 RS-3 RS-3 RS-3 RS-3 RS-3 RS-3 RS-3 RS-3 RS-3 RS-3 RS-3 RS-3 RS-3 RS-3 RS-3 RS-3 RS-3 RS-3 RS-3 RS-3 RS-3 RS-3 RS-3 RS-3 RS-3 RS-3 RS-3 RS-3 RS-3 RS-3 RS-3 RS-3 RS-3 RS-3 RS-3 RS-3 RS-3 RS-3 RS-3 RS-3 RS-3 RS-3 RS-3 RS-3 RS-3 RS-3 RS-3 RS-3 RS-3 RS-3 RS-3 RS-3 RS-3 RS-3 RS-3 RS-3 RS-3 RS-3 RS-3 RS-3 RS-3 RS-3 RS-3 RS-3 RS-3 RS-3 RS-3 RS-3 RS-3 RS-3 RS-3 RS-3 RS-3 RS-3 RS-3 RS-3 RS-3 RS-3 RS-3 RS-3 RS-3 RS-3 RS-3 RS-3 RS-3 RS-3 RS-3 RS-3 RS-3 RS-3 RS-3 RS-3 RS-3 RS-3 RS-3 RS-3 RS-3 RS-3 RS-3 RS-3 RS-3 RS-3 RS-3 RS-3 RS-3 RS-3 RS-3 RS-3 RS-3 RS-3 RS-3 RS-3 RS-3 RS-3 RS-3 RS-3 RS-3 RS-3 RS-3 RS-3 RS-3 RS-3 RS-3 RS-3 RS-3 RS-3 RS-3 RS-3 RS-3 RS-3 RS-3 RS-3 RS-3 RS-3 RS-3 RS-3 RS-3 RS-3 RS-3 RS-3 RS-3 RS-3 RS-3 RS-3 RS-3 RS-3 RS-3 RS-3 RS-3 RS-3 RS-3 RS-3 RS-3 RS-3 RS-3 RS-3 RS-3 RS-3 RS-3 RS-3 RS-3 RS-3 RS-3 RS-3 RS-3 RS-3 RS-3 RS-3 RS-3 RS-3 RS-3 RS-3 RS-3 RS-3 RS-3 RS-3 RS-3 RS-3 RS-3 RS-3 RS-3 RS-3 RS-3 RS-3 RS-3 RS-3 RS-3 RS-3 RS-3 RS-3 RS-3 RS-3 RS-3 RS-3 RS-3 RS-3 RS-3 RS-3 RS-3 RS-3 RS-3 RS-3 RS-3 RS-3 RS-3 RS-3 RS-3 RS-3 RS-3 RS-3 RS-3 RS-3 RS-3 RS-3 RS-3 RS-3 RS-3 RS-3 RS-3 RS-3 RS-3 RS-3 RS-3 RS-3 RS-3 RS-3 RS-3 RS-3 RS-3 RS-3 RS-3 RS-3 RS-3 RS-3 RS-3 RS-3 RS-3 RS-3 RS-3 RS-3 RS-3 RS-3 RS-3 RS-3 RS-3 RS-3 RS-3 RS-3 RS-3 RS-3 RS-3 RS-3 RS-3 RS-3 RS-3 RS-3 RS-3 RS-3 RS-3 RS-3 RS-3 RS-3 RS-3 RS-3 | 20 WOODLAWN 20 WASHINGTON PARK 20 ENGLEWOOD 20 ENGLEWOOD 20 ENGLEWOOD 20 ENGLEWOOD 20 ENGLEWOOD 20 WASHINGTON PARK 20 WASHINGTON PARK 20 ENGLEWOOD 20 WOODLAWN 20 WOODLAWN 20 WOODLAWN 20 WOODLAWN 20 NEW CITY | Unverified | | - |
| 20-22-204-004-0000 20-15-117-009-0000 20-16-110-0026-0000 20-16-100-026-0000 20-16-120-008-0000 20-16-120-008-0000 20-16-120-0010000 20-16-415-012-0000 20-16-415-012-0000 20-16-129-043-0000 20-16-129-043-0000 20-16-129-077-0000 20-16-407-005-0000 20-16-418-007-0000 20-16-418-007-0000 20-16-418-007-0000 20-16-418-007-0000 20-16-418-007-0000 20-16-418-007-0000 20-16-418-007-0000 20-16-418-007-0000 20-16-418-001-0000 20-16-418-011-0000 20-16-418-011-0000 20-16-418-011-0000 20-16-418-011-0000 20-16-418-011-0000 20-16-418-011-0000 20-16-418-011-0000 20-16-418-011-0000 20-16-418-011-0000 20-16-418-011-0000 20-16-418-011-0000 20-16-418-011-0000 20-16-418-011-0000 20-16-418-011-0000 20-16-418-011-00000 20-16-418-011-0000 20-16-418-011-0000 20-16-418-011-0000 20-16-418-011-0000 20-16-418-011-0000 20-16-418-011-0000 | 615 E 63RD ST 5743 S PRAIRIE AVE 5800 S PRINCETON AVE 5831 S HALSTED ST 5839 S HALSTED ST 5529 S STEWART AVE 6125 S STEWART AVE 5756 S PERRY AVE 5814 S CALUMET AVE 5824 S LOWE AVE 5922 S PRINCETON AVE 5934 I LOWE AVE 5922 S PRINCETON AVE 341 W 59TH PL 6139 S PRINCETON AVE 326 W 60TH PL 6110 S LANGLEY AVE 625 E 58RD ST 330 W 59TH PL 5001 S ASHLAND AVE 5049 S ASHLAND AVE 5049 S ASHLAND AVE 5049 S ASHLAND AVE 5151 W 515T ST 4951 S HALSTED ST 4951 S THROOP ST 1222 W 52ND ST 5221 S ABERDEEN ST 5222 S SANGAMON ST 5355 S AMAY ST 6038 S INDIANA AVE | Owned by City | | B3-3 RM-5 RS-3 C1-2 M1-2 RS-3 RS-3 RS-3 RS-3 RS-3 RS-3 RS-3 RS-3 RS-3 RS-3 RS-3 RS-3 RS-3 RS-3 RS-3 RS-3 RS-3 RS-3 RS-3 RS-3 RS-3 RS-3 RS-3 RS-3 RS-3 RS-3 RS-3 RS-3 RS-3 RS-3 RS-3 RS-3 RS-3 RS-3 RS-3 RS-3 RS-3 RS-3 RS-3 RS-3 RS-3 RS-3 RS-3 RS-3 RS-3 RS-3 RS-3 RS-3 RS-3 RS-3 RS-3 RS-3 RS-3 RS-3 RS-3 RS-3 RS-3 RS-3 RS-3 RS-3 RS-3 RS-3 RS-3 RS-3 RS-3 RS-3 RS-3 RS-3 RS-3 RS-3 RS-3 RS-3 RS-3 RS-3 RS-3 RS-3 RS-3 RS-3 RS-3 RS-3 RS-3 RS-3 RS-3 RS-3 RS-3 RS-3 RS-3 RS-3 RS-3 RS-3 RS-3 RS-3 RS-3 RS-3 RS-3 RS-3 RS-3 RS-3 RS-3 RS-3 RS-3 RS-3 RS-3 RS-3 RS-3 RS-3 RS-3 RS-3 RS-3 RS-3 RS-3 RS-3 RS-3 RS-3 RS-3 RS-3 RS-3 RS-3 RS-3 RS-3 RS-3 RS-3 RS-3 RS-3 RS-3 RS-3 RS-3 RS-3 RS-3 RS-3 RS-3 RS-3 RS-3 RS-3 RS-3 RS-3 RS-3 RS-3 RS-3 RS-3 RS-3 RS-3 RS-3 RS-3 RS-3 RS-3 RS-3 RS-3 RS-3 RS-3 RS-3 RS-3 RS-3 RS-3 RS-3 RS-3 RS-3 RS-3 RS-3 RS-3 RS-3 RS-3 RS-3 RS-3 RS-3 RS-3 RS-3 RS-3 RS-3 RS-3 RS-3 RS-3 RS-3 RS-3 RS-3 RS-3 RS-3 RS-3 RS-3 RS-3 RS-3 RS-3 RS-3 RS-3 RS-3 RS-3 RS-3 RS-3 RS-3 RS-3 RS-3 RS-3 RS-3 RS-3 RS-3 RS-3 RS-3 RS-3 RS-3 RS-3 RS-3 RS-3 RS-3 RS-3 RS-3 RS-3 RS-3 RS-3 RS-3 RS-3 RS-3 RS-3 RS-3 RS-3 RS-3 RS-3 RS-3 RS-3 RS-3 RS-3 RS-3 RS-3 RS-3 RS-3 RS-3 RS-3 RS-3 RS-3 RS-3 RS-3 RS-3 RS-3 RS-3 RS-3 RS-3 RS-3 RS-3 RS-3 RS-3 RS-3 RS-3 RS-3 RS-3 RS-3 RS-3 RS-3 RS-3 RS-3 RS-3 RS-3 RS-3 RS-3 RS-3 RS-3 RS-3 RS-3 RS-3 RS-3 RS-3 RS-3 RS-3 RS-3 RS-3 RS-3 RS-3 RS-3 RS-3 RS-3 RS-3 RS-3 RS-3 RS-3 RS-3 RS-3 RS-3 RS-3 RS-3 RS-3 RS-3 RS-3 RS-3 RS-3 RS-3 RS-3 RS-3 RS-3 RS-3 RS-3 RS-3 RS-3 RS-3 RS-3 RS-3 RS-3 RS-3 RS-3 RS-3 RS-3 RS-3 RS-3 RS-3 RS-3 RS-3 RS-3 RS-3 RS-3 RS-3 RS-3 RS-3 RS-3 RS-3 RS-3 RS-3 RS-3 RS-3 RS-3 RS-3 RS-3 RS-3 RS-3 RS-3 RS-3 RS-3 RS-3 RS-3 RS-3 RS-3 RS-3 RS-3 RS-3 RS-3 RS-3 RS-3 RS-3 RS-3 RS-3 | 20 WOODLAWN 20 WASHINSTON PARK 20 ENGLEWOOD 20 ENGLEWOOD 20 ENGLEWOOD 20 ENGLEWOOD 20 ENGLEWOOD 20 ENGLEWOOD 20 WASHINGTON PARK 20 WASHINGTON PARK 20 ENGLEWOOD 20 WOODLAWN 20 WOODLAWN 20 WOODLAWN 20 WOODLAWN 20 ENGLEWOOD 20 NEW CITY | Unverified | | - |
| 20-22-204-004-0000 20-15-117-009-0000 20-16-117-009-0000 20-16-100-026-0000 20-16-100-026-0000 20-16-120-008-0000 20-16-120-008-0000 20-16-415-012-0000 20-16-415-012-0000 20-16-415-012-0000 20-16-400-035-0000 20-16-400-035-0000 20-16-418-007-0000 20-16-418-007-0000 20-16-418-007-0000 20-16-418-007-0000 20-15-413-019-0000 20-15-421-031-0000 20-15-421-031-0000 20-08-124-001-0000 20-08-124-001-0000 20-08-124-001-0000 20-08-121-046-0000 20-08-131-0010-0000 20-08-101-0010-0000 20-08-101-0010-0000 20-08-101-0010-0000 20-08-101-0010-0000 20-08-101-0000 20-08-110-0000 20-08-110-0000 20-08-110-0000 20-08-110-0000 20-08-110-0000 20-08-110-00000 20-08-110-00000 20-08-110-00000 20-08-110-00000 20-08-110-00000 20-08-110-000000 20-08-110-000000 20-08-110-000000 20-08-110-000000 20-08-110-0000000 20-08-110-00000000 20-08-110-0000000000 | 615 E 63RD ST 5743 S PRAIRIE AVE 5800 S PRINCETON AVE 5631 S HALSTED ST 5839 S HALSTED ST 5839 S HALSTED ST 5529 S STEWART AVE 6125 S STEWART AVE 5756 S PERRY AVE 5814 S CALUMET AVE 5814 S CALUMET AVE 5834 S LOWE AVE 5922 S PRINCETON AVE 341 W 59TH PL 6159 S PRINCETON AVE 346 W 60TH PL 6110 S LANGLEY AVE 652 E 63RD ST 330 W 59TH PL 5001 S ASHLAND AVE 5049 S ASHLAND AVE 5049 S ASHLAND AVE 51514 W 515T ST 4951 S HALSTED ST 4951 S HALSTED ST 4952 S LOOMIS BLVD 4757 S THROOP ST 1222 W 52ND ST 5221 S ABERDEEN ST 5202 S SANGAMON ST 5355 S MAY ST 6038 S INDIANA AVE 831 W 53RD PL | Owned by City | | B3-3 RM-5 RS-3 C1-2 M1-2 RS-3 RS-3 RS-3 RS-3 RS-3 RS-3 RS-3 RS-3 | 20 WOODLAWN 20 WASHINGTON PARK 20 ENGLEWOOD 20 ENGLEWOOD 20 ENGLEWOOD 20 ENGLEWOOD 20 ENGLEWOOD 20 ENGLEWOOD 20 WASHINGTON PARK 20 ENGLEWOOD 20 NEW CITY | Unverified | | - |
| 20-22-204-004-0000 20-15-117-009-0000 20-16-1107-009-0000 20-16-100-026-0000 20-16-120-008-0000 20-16-120-008-0000 20-16-120-008-0000 20-16-219-043-0000 20-16-219-043-0000 20-16-219-043-0000 20-16-400-035-0000 20-16-400-035-0000 20-16-403-000-0000 20-16-403-004-0000 20-16-433-004-0000 20-16-433-004-0000 20-15-431-019-0000 20-15-421-031-0000 20-15-421-031-0000 20-15-421-031-0000 20-08-124-001-0000 20-08-124-001-0000 20-08-124-001-0000 20-08-124-001-0000 20-08-124-001-0000 20-08-121-064-0000 20-08-121-062-0000 20-08-110-0000 20-08-110-0000 20-08-110-0000 20-08-110-000000 20-08-110-00000 20-08-110-000000 20-08-110-0000000 20-08-110-000000000000000000000000000000 | 615 E 63RD ST 5743 S PRAIRIE AVE 5800 S PRINCETON AVE 5631 S HALSTED ST 5839 S HALSTED ST 5839 S HALSTED ST 5839 S FLAWART AVE 6125 S STEWART AVE 6125 S STEWART AVE 5756 S PERRY AVE 5844 S ALUMET AVE 5634 S LOWE AVE 5922 S PRINCETON AVE 341 W 59TH PL 6159 S PRINCETON AVE 3945 S PRINCETON AVE 326 W 60TH PL 6110 S LANGLEY AVE 652 E 63RD ST 330 W 59TH PL 5001 S ASHLAND AVE 5049 S ASHLAND AVE 5151 W 515T ST 4951 S HALSTED ST 4952 S LOOMIS BLVD 4757 S THROOP ST 1222 W 52ND ST 5221 S ABERDEEN ST 5221 S ABERDEEN ST 5222 S ABRAGMON ST 5355 S MAY ST 6038 S INDIANA AVE 831 W 53RD PL 4801 S MORGAN ST | Owned by City | | B3-3 RM-5 RS-3 C1-2 M1-2 RS-3 RS-3 RS-3 RS-3 RS-3 RS-3 RS-3 RS-3 RS-3 RS-3 RS-3 RS-3 RS-3 RS-3 RS-3 RS-3 RS-3 RS-3 RS-3 RS-3 RS-3 RS-3 RS-3 RS-3 RS-3 RS-3 RS-3 RS-3 RS-3 RS-3 RS-3 RS-3 RS-3 RS-3 RS-3 RS-3 RS-3 RS-3 RS-3 RS-3 RS-3 RS-3 RS-3 RS-3 RS-3 RS-3 RS-3 RS-3 RS-3 RS-3 RS-3 RS-3 RS-3 RS-3 RS-3 RS-3 RS-3 RS-3 RS-3 RS-3 RS-3 RS-3 RS-3 RS-3 RS-3 RS-3 RS-3 RS-3 RS-3 RS-3 RS-3 RS-3 RS-3 RS-3 RS-3 RS-3 RS-3 RS-3 RS-3 RS-3 RS-3 RS-3 RS-3 RS-3 RS-3 RS-3 RS-3 RS-3 RS-3 RS-3 RS-3 RS-3 RS-3 RS-3 RS-3 RS-3 RS-3 RS-3 RS-3 RS-3 RS-3 RS-3 RS-3 RS-3 RS-3 RS-3 RS-3 RS-3 RS-3 RS-3 RS-3 RS-3 RS-3 RS-3 RS-3 RS-3 RS-3 RS-3 RS-3 RS-3 RS-3 RS-3 RS-3 RS-3 RS-3 RS-3 RS-3 RS-3 RS-3 RS-3 RS-3 RS-3 RS-3 RS-3 RS-3 RS-3 RS-3 RS-3 RS-3 RS-3 RS-3 RS-3 RS-3 RS-3 RS-3 RS-3 RS-3 RS-3 RS-3 RS-3 RS-3 RS-3 RS-3 RS-3 RS-3 RS-3 RS-3 RS-3 RS-3 RS-3 RS-3 RS-3 RS-3 RS-3 RS-3 RS-3 RS-3 RS-3 RS-3 RS-3 RS-3 RS-3 RS-3 RS-3 RS-3 RS-3 RS-3 RS-3 RS-3 RS-3 RS-3 RS-3 RS-3 RS-3 RS-3 RS-3 RS-3 RS-3 RS-3 RS-3 RS-3 RS-3 RS-3 RS-3 RS-3 RS-3 RS-3 RS-3 RS-3 RS-3 RS-3 RS-3 RS-3 RS-3 RS-3 RS-3 RS-3 RS-3 RS-3 RS-3 RS-3 RS-3 RS-3 RS-3 RS-3 RS-3 RS-3 RS-3 RS-3 RS-3 RS-3 RS-3 RS-3 RS-3 RS-3 RS-3 RS-3 RS-3 RS-3 RS-3 RS-3 RS-3 RS-3 RS-3 RS-3 RS-3 RS-3 RS-3 RS-3 RS-3 RS-3 RS-3 RS-3 RS-3 RS-3 RS-3 RS-3 RS-3 RS-3 RS-3 RS-3 RS-3 RS-3 RS-3 RS-3 RS-3 RS-3 RS-3 RS-3 RS-3 RS-3 RS-3 RS-3 RS-3 RS-3 RS-3 RS-3 RS-3 RS-3 RS-3 RS-3 RS-3 RS-3 RS-3 RS-3 RS-3 RS-3 RS-3 RS-3 RS-3 RS-3 RS-3 RS-3 RS-3 RS-3 RS-3 RS-3 RS-3 RS-3 RS-3 RS-3 RS-3 RS-3 RS-3 RS-3 RS-3 RS-3 RS-3 RS-3 RS-3 RS-3 RS-3 RS-3 RS-3 RS-3 RS-3 RS-3 RS-3 RS-3 RS-3 RS-3 RS-3 RS-3 RS-3 RS-3 RS-3 RS-3 RS-3 RS-3 RS-3 RS-3 RS-3 RS-3 RS-3 RS-3 RS-3 RS-3 RS-3 RS-3 RS-3 RS-3 RS-3 RS-3 RS-3 RS-3 RS-3 | 20 WOODLAWN 20 WASHINGTON PARK 20 ENGLEWOOD 20 ENGLEWOOD 20 ENGLEWOOD 20 ENGLEWOOD 20 ENGLEWOOD 20 ENGLEWOOD 20 WASHINGTON PARK 20 WASHINGTON PARK 20 ENGLEWOOD 20 WOODLAWN 20 WOODLAWN 20 WOODLAWN 20 WOODLAWN 20 NEW CITY | Unverified | | - |
| 20-22-204-004-0000 20-15-117-009-0000 20-16-110-0026-0000 20-16-100-026-0000 20-16-120-008-0000 20-16-120-008-0000 20-16-120-008-0000 20-16-415-012-0000 20-16-415-012-0000 20-16-129-043-0000 20-16-129-043-0000 20-16-129-077-0000 20-16-407-005-0000 20-16-418-007-0000 20-16-418-007-0000 20-16-418-007-0000 20-16-418-007-0000 20-16-418-007-0000 20-16-418-007-0000 20-16-418-007-0000 20-16-418-007-0000 20-16-418-007-0000 20-16-418-001-0000 20-16-418-001-0000 20-16-418-001-0000 20-16-418-001-0000 20-16-418-001-0000 20-111-008-0000 20-08-125-041-0000 20-08-126-041-0000 20-08-112-046-0000 20-08-418-021-0000 20-08-418-021-0000 20-08-418-021-0000 20-08-418-021-0000 20-08-418-021-0000 20-08-418-021-0000 20-08-418-021-0000 20-08-418-021-0000 20-08-418-021-0000 20-08-418-021-0000 20-08-418-031-0000 20-08-418-031-0000 20-08-418-031-0000 20-08-418-031-0000 20-08-418-031-0000 | 615 E 63RD ST 5743 S PRAIRIE AVE 5800 S PRINCETON AVE 5831 S HALSTED ST 5839 S HALSTED ST 5529 S STEWART AVE 6125 S STEWART AVE 5756 S PERRY AVE 5814 S CALUMET AVE 5814 S CALUMET AVE 5922 S PRINCETON AVE 5941 W 59TH PL 6139 S PRINCETON AVE 326 W 60TH PL 6130 S LANGLEY AVE 636 S INDICATOR ST 330 W 59TH PL 5110 S ASHLAND AVE 5915 S PRINCETON AVE 5945 S PRINCETON AVE 5945 S PRINCETON AVE 5945 S PRINCETON AVE 5945 S PRINCETON AVE 5151 W 515T ST 5001 S ASHLAND AVE 5049 S ASHLAND AVE 5049 S ASHLAND AVE 5151 W 515T ST 5151 S THROOP ST 5122 S ABERDEEN ST 5221 S ABERDEEN ST 5222 S SANGAMON ST 5325 S SANGAMON ST 5335 S MAY ST 6038 S INDIANA AVE 831 W 53RD PL 8401 S MORGAN ST 5338 S HALSTED ST | Owned by City | | B3-3 RM-5 RS-3 C1-2 M1-2 RS-3 RS-3 RS-3 RS-3 RS-3 RS-3 RS-3 RS-3 RS-3 RS-3 RS-3 RS-3 RS-3 RS-3 RS-3 RS-3 RS-3 RS-3 RS-3 RS-3 RS-3 RS-3 RS-3 RS-3 RS-3 RS-3 RS-3 RS-3 RS-3 RS-3 RS-3 RS-3 RS-3 RS-3 RS-3 RS-3 RS-3 RS-3 RS-3 RS-3 RS-3 RS-3 RS-3 RS-3 RS-3 RS-3 RS-3 RS-3 RS-3 RS-3 RS-3 RS-3 RS-3 RS-3 RS-3 RS-3 RS-3 RS-3 RS-3 RS-3 RS-3 RS-3 RS-3 RS-3 RS-3 RS-3 RS-3 RS-3 RS-3 RS-3 RS-3 RS-3 RS-3 RS-3 RS-3 RS-3 RS-3 RS-3 RS-3 RS-3 RS-3 RS-3 RS-3 RS-3 RS-3 RS-3 RS-3 RS-3 RS-3 RS-3 RS-3 RS-3 RS-3 RS-3 RS-3 RS-3 RS-3 RS-3 RS-3 RS-3 RS-3 RS-3 RS-3 RS-3 RS-3 RS-3 RS-3 RS-3 RS-3 RS-3 RS-3 RS-3 RS-3 RS-3 RS-3 RS-3 RS-3 RS-3 RS-3 RS-3 RS-3 RS-3 RS-3 RS-3 RS-3 RS-3 RS-3 RS-3 RS-3 RS-3 RS-3 RS-3 RS-3 RS-3 RS-3 RS-3 RS-3 RS-3 RS-3 RS-3 RS-3 RS-3 RS-3 RS-3 RS-3 RS-3 RS-3 RS-3 RS-3 RS-3 RS-3 RS-3 RS-3 RS-3 RS-3 RS-3 RS-3 RS-3 RS-3 RS-3 RS-3 RS-3 RS-3 RS-3 RS-3 RS-3 RS-3 RS-3 RS-3 RS-3 RS-3 RS-3 RS-3 RS-3 RS-3 RS-3 RS-3 RS-3 RS-3 RS-3 RS-3 RS-3 RS-3 RS-3 RS-3 RS-3 RS-3 RS-3 RS-3 RS-3 RS-3 RS-3 RS-3 RS-3 RS-3 RS-3 RS-3 RS-3 RS-3 RS-3 RS-3 RS-3 RS-3 RS-3 RS-3 RS-3 RS-3 RS-3 RS-3 RS-3 RS-3 RS-3 RS-3 RS-3 RS-3 RS-3 RS-3 RS-3 RS-3 RS-3 RS-3 RS-3 RS-3 RS-3 RS-3 RS-3 RS-3 RS-3 RS-3 RS-3 RS-3 RS-3 RS-3 RS-3 RS-3 RS-3 RS-3 RS-3 RS-3 RS-3 RS-3 RS-3 RS-3 RS-3 RS-3 RS-3 RS-3 RS-3 RS-3 RS-3 RS-3 RS-3 RS-3 RS-3 RS-3 RS-3 RS-3 RS-3 RS-3 RS-3 RS-3 RS-3 RS-3 RS-3 RS-3 RS-3 RS-3 RS-3 RS-3 RS-3 RS-3 RS-3 RS-3 RS-3 RS-3 RS-3 RS-3 RS-3 RS-3 RS-3 RS-3 RS-3 RS-3 RS-3 RS-3 RS-3 RS-3 RS-3 RS-3 RS-3 RS-3 RS-3 RS-3 RS-3 RS-3 RS-3 RS-3 RS-3 RS-3 RS-3 RS-3 RS-3 RS-3 RS-3 RS-3 RS-3 RS-3 RS-3 RS-3 RS-3 RS-3 RS-3 RS-3 RS-3 RS-3 RS-3 RS-3 RS-3 RS-3 RS-3 RS-3 RS-3 RS-3 RS-3 RS-3 RS-3 RS-3 RS-3 RS-3 RS-3 RS-3 RS-3 RS-3 RS-3 RS-3 RS-3 | 20 WOODLAWN 20 WASHINGTON PARK 20 ENGLEWOOD 20 WASHINGTON PARK 20 WASHINGTON PARK 20 ENGLEWOOD 20 WOODLAWN 20 WOODLAWN 20 WOODLAWN 20 ENGLEWOOD 20 NEW CITY | Unverified | | - |
| 20-22-204-004-0000 20-15-117-009-0000 20-16-110-0026-0000 20-16-100-026-0000 20-16-120-008-0000 20-16-120-008-0000 20-16-120-008-0000 20-16-415-012-0000 20-16-415-012-0000 20-16-129-043-0000 20-16-129-043-0000 20-16-129-077-0000 20-16-407-005-0000 20-16-418-007-0000 20-16-418-007-0000 20-16-418-007-0000 20-16-418-007-0000 20-16-418-007-0000 20-16-418-007-0000 20-16-418-007-0000 20-16-418-007-0000 20-16-418-007-0000 20-16-418-001-0000 20-16-418-001-0000 20-16-418-001-0000 20-16-418-001-0000 20-16-418-001-0000 20-111-008-0000 20-08-125-041-0000 20-08-126-041-0000 20-08-112-046-0000 20-08-418-021-0000 20-08-418-021-0000 20-08-418-021-0000 20-08-418-021-0000 20-08-418-021-0000 20-08-418-021-0000 20-08-418-021-0000 20-08-418-021-0000 20-08-418-021-0000 20-08-418-021-0000 20-08-418-031-0000 20-08-418-031-0000 20-08-418-031-0000 20-08-418-031-0000 20-08-418-031-0000 | 615 E 63RD ST 5743 S PRAIRIE AVE 5800 S PRINCETON AVE 5631 S HALSTED ST 5839 S HALSTED ST 5839 S HALSTED ST 5839 S FLAWART AVE 6125 S STEWART AVE 6125 S STEWART AVE 5756 S PERRY AVE 5844 S ALUMET AVE 5634 S LOWE AVE 5922 S PRINCETON AVE 341 W 59TH PL 6159 S PRINCETON AVE 3945 S PRINCETON AVE 326 W 60TH PL 6110 S LANGLEY AVE 652 E 63RD ST 330 W 59TH PL 5001 S ASHLAND AVE 5049 S ASHLAND AVE 5151 W 515T ST 4951 S HALSTED ST 4952 S LOOMIS BLVD 4757 S THROOP ST 1222 W 52ND ST 5221 S ABERDEEN ST 5221 S ABERDEEN ST 5222 S ABRAGMON ST 5355 S MAY ST 6038 S INDIANA AVE 831 W 53RD PL 4801 S MORGAN ST | Owned by City | | B3-3 RM-5 RS-3 C1-2 M1-2 RS-3 RS-3 RS-3 RS-3 RS-3 RS-3 RS-3 RS-3 RS-3 RS-3 RS-3 RS-3 RS-3 RS-3 RS-3 RS-3 RS-3 RS-3 RS-3 RS-3 RS-3 RS-3 RS-3 RS-3 RS-3 RS-3 RS-3 RS-3 RS-3 RS-3 RS-3 RS-3 RS-3 RS-3 RS-3 RS-3 RS-3 RS-3 RS-3 RS-3 RS-3 RS-3 RS-3 RS-3 RS-3 RS-3 RS-3 RS-3 RS-3 RS-3 RS-3 RS-3 RS-3 RS-3 RS-3 RS-3 RS-3 RS-3 RS-3 RS-3 RS-3 RS-3 RS-3 RS-3 RS-3 RS-3 RS-3 RS-3 RS-3 RS-3 RS-3 RS-3 RS-3 RS-3 RS-3 RS-3 RS-3 RS-3 RS-3 RS-3 RS-3 RS-3 RS-3 RS-3 RS-3 RS-3 RS-3 RS-3 RS-3 RS-3 RS-3 RS-3 RS-3 RS-3 RS-3 RS-3 RS-3 RS-3 RS-3 RS-3 RS-3 RS-3 RS-3 RS-3 RS-3 RS-3 RS-3 RS-3 RS-3 RS-3 RS-3 RS-3 RS-3 RS-3 RS-3 RS-3 RS-3 RS-3 RS-3 RS-3 RS-3 RS-3 RS-3 RS-3 RS-3 RS-3 RS-3 RS-3 RS-3 RS-3 RS-3 RS-3 RS-3 RS-3 RS-3 RS-3 RS-3 RS-3 RS-3 RS-3 RS-3 RS-3 RS-3 RS-3 RS-3 RS-3 RS-3 RS-3 RS-3 RS-3 RS-3 RS-3 RS-3 RS-3 RS-3 RS-3 RS-3 RS-3 RS-3 RS-3 RS-3 RS-3 RS-3 RS-3 RS-3 RS-3 RS-3 RS-3 RS-3 RS-3 RS-3 RS-3 RS-3 RS-3 RS-3 RS-3 RS-3 RS-3 RS-3 RS-3 RS-3 RS-3 RS-3 RS-3 RS-3 RS-3 RS-3 RS-3 RS-3 RS-3 RS-3 RS-3 RS-3 RS-3 RS-3 RS-3 RS-3 RS-3 RS-3 RS-3 RS-3 RS-3 RS-3 RS-3 RS-3 RS-3 RS-3 RS-3 RS-3 RS-3 RS-3 RS-3 RS-3 RS-3 RS-3 RS-3 RS-3 RS-3 RS-3 RS-3 RS-3 RS-3 RS-3 RS-3 RS-3 RS-3 RS-3 RS-3 RS-3 RS-3 RS-3 RS-3 RS-3 RS-3 RS-3 RS-3 RS-3 RS-3 RS-3 RS-3 RS-3 RS-3 RS-3 RS-3 RS-3 RS-3 RS-3 RS-3 RS-3 RS-3 RS-3 RS-3 RS-3 RS-3 RS-3 RS-3 RS-3 RS-3 RS-3 RS-3 RS-3 RS-3 RS-3 RS-3 RS-3 RS-3 RS-3 RS-3 RS-3 RS-3 RS-3 RS-3 RS-3 RS-3 RS-3 RS-3 RS-3 RS-3 RS-3 RS-3 RS-3 RS-3 RS-3 RS-3 RS-3 RS-3 RS-3 RS-3 RS-3 RS-3 RS-3 RS-3 RS-3 RS-3 RS-3 RS-3 RS-3 RS-3 RS-3 RS-3 RS-3 RS-3 RS-3 RS-3 RS-3 RS-3 RS-3 RS-3 RS-3 RS-3 RS-3 RS-3 RS-3 RS-3 RS-3 RS-3 RS-3 RS-3 RS-3 RS-3 RS-3 RS-3 RS-3 RS-3 RS-3 RS-3 RS-3 RS-3 RS-3 RS-3 RS-3 RS-3 RS-3 RS-3 RS-3 RS-3 | 20 WOODLAWN 20 WASHINGTON PARK 20 ENGLEWOOD 20 ENGLEWOOD 20 ENGLEWOOD 20 ENGLEWOOD 20 ENGLEWOOD 20 ENGLEWOOD 20 WASHINGTON PARK 20 WASHINGTON PARK 20 ENGLEWOOD 20 WOODLAWN 20 WOODLAWN 20 WOODLAWN 20 WOODLAWN 20 NEW CITY | Unverified | | - |
| 20-22-204-004-0000 20-15-117-009-0000 20-16-117-009-0000 20-16-100-026-0000 20-16-100-026-0000 20-16-120-008-0000 20-16-120-008-0000 20-16-129-043-0000 20-16-129-043-0000 20-16-129-043-0000 20-16-102-097-0000 20-16-400-035-0000 20-16-403-004-0000 20-16-418-007-0000 20-16-418-007-0000 20-16-418-007-0000 20-15-413-019-0000 20-15-421-031-0000 20-16-400-039-0000 20-16-400-039-0000 20-16-400-039-0000 20-16-400-039-0000 20-16-400-039-0000 20-16-400-039-0000 20-16-400-039-0000 20-16-400-039-0000 20-16-400-039-0000 20-16-400-039-0000 20-16-400-039-0000 20-16-400-039-0000 20-16-400-0000 20-16-400-0000 20-16-400-0000 20-16-400-0000 20-16-400-0000 20-16-400-0000 20-16-400-0000 20-16-400-0000 20-16-400-0000 20-16-400-0000 20-16-400-0000 20-16-400-0000 20-16-400-0000 20-16-400-0000 20-16-400-0000 20-16-400-0000 20-16-400-0000 20-16-400-0000 20-16-400-0000 20-16-400-0000 20-16-400-0000 20-16-400-0000 20-16-400-0000 20-16-400-0000 20-16-400-0000 20-16-400-0000 20-16-400-0000 20-16-400-0000 20-16-400-0000 20-16-400-0000 20-16-400-0000 20-16-400-0000 20-16-400-0000 20-16-400-0000 20-16-400-0000 20-16-400-0000 20-16-400-0000 20-16-400-0000 20-16-400-0000 20-16-400-0000 20-16-400-0000 20-16-400-0000 20-16-400-00000 20-16-400-0000 20-16-400-0000 20-16-400-0000 20-16-400-0000 20-16-400-0000 20-16-400-0000 20-16-400-0000 20-16-400-0000 20-16-400-0000 20-16-400-0000 20-16-400-0000 20-16-400-0000 20-16-400-0000 20-16-400-0000 20-16-400-0000 20-16-400-0000 20-16-400-00000 20-16-400-0000 20-16-400-0000 20-16-400-0000 20-16-400-0000 20-16-400-0000 20-16-400-0000 20-16-400-0000 20-16-400-0000 20-16-400-0000 20-16-400-0000 20-16-400-0000 20-16-400-0000 20-16-400000 20-16-400000 20-16-400000 20-16-400000 20-16-400000000 20-16-40000000000000000000000000000000000 | 615 E 63RD ST 5743 S PRAIRIE AVE 5800 S PRINCETON AVE 5831 S HALSTED ST 5839 S HALSTED ST 5529 S STEWART AVE 6125 S STEWART AVE 5756 S PERRY AVE 5814 S CALUMET AVE 5814 S CALUMET AVE 5922 S PRINCETON AVE 5941 W 59TH PL 6139 S PRINCETON AVE 326 W 60TH PL 6130 S LANGLEY AVE 636 S INDICATOR ST 330 W 59TH PL 5110 S ASHLAND AVE 5915 S PRINCETON AVE 5945 S PRINCETON AVE 5945 S PRINCETON AVE 5945 S PRINCETON AVE 5945 S PRINCETON AVE 5151 W 515T ST 5001 S ASHLAND AVE 5049 S ASHLAND AVE 5049 S ASHLAND AVE 5151 W 515T ST 5151 S THROOP ST 5122 S ABERDEEN ST 5221 S ABERDEEN ST 5222 S SANGAMON ST 5325 S SANGAMON ST 5335 S MAY ST 6038 S INDIANA AVE 831 W 53RD PL 8401 S MORGAN ST 5338 S HALSTED ST | Owned by City | | B3-3 RM-5 RS-3 C1-2 M1-2 RS-3 RS-3 RS-3 RS-3 RS-3 RS-3 RS-3 RS-3 RS-3 RS-3 RS-3 RS-3 RS-3 RS-3 RS-3 RS-3 RS-3 RS-3 RS-3 RS-3 RS-3 RS-3 RS-3 RS-3 RS-3 RS-3 RS-3 RS-3 RS-3 RS-3 RS-3 RS-3 RS-3 RS-3 RS-3 RS-3 RS-3 RS-3 RS-3 RS-3 RS-3 RS-3 RS-3 RS-3 RS-3 RS-3 RS-3 RS-3 RS-3 RS-3 RS-3 RS-3 RS-3 RS-3 RS-3 RS-3 RS-3 RS-3 RS-3 RS-3 RS-3 RS-3 RS-3 RS-3 RS-3 RS-3 RS-3 RS-3 RS-3 RS-3 RS-3 RS-3 RS-3 RS-3 RS-3 RS-3 RS-3 RS-3 RS-3 RS-3 RS-3 RS-3 RS-3 RS-3 RS-3 RS-3 RS-3 RS-3 RS-3 RS-3 RS-3 RS-3 RS-3 RS-3 RS-3 RS-3 RS-3 RS-3 RS-3 RS-3 RS-3 RS-3 RS-3 RS-3 RS-3 RS-3 RS-3 RS-3 RS-3 RS-3 RS-3 RS-3 RS-3 RS-3 RS-3 RS-3 RS-3 RS-3 RS-3 RS-3 RS-3 RS-3 RS-3 RS-3 RS-3 RS-3 RS-3 RS-3 RS-3 RS-3 RS-3 RS-3 RS-3 RS-3 RS-3 RS-3 RS-3 RS-3 RS-3 RS-3 RS-3 RS-3 RS-3 RS-3 RS-3 RS-3 RS-3 RS-3 RS-3 RS-3 RS-3 RS-3 RS-3 RS-3 RS-3 RS-3 RS-3 RS-3 RS-3 RS-3 RS-3 RS-3 RS-3 RS-3 RS-3 RS-3 RS-3 RS-3 RS-3 RS-3 RS-3 RS-3 RS-3 RS-3 RS-3 RS-3 RS-3 RS-3 RS-3 RS-3 RS-3 RS-3 RS-3 RS-3 RS-3 RS-3 RS-3 RS-3 RS-3 RS-3 RS-3 RS-3 RS-3 RS-3 RS-3 RS-3 RS-3 RS-3 RS-3 RS-3 RS-3 RS-3 RS-3 RS-3 RS-3 RS-3 RS-3 RS-3 RS-3 RS-3 RS-3 RS-3 RS-3 RS-3 RS-3 RS-3 RS-3 RS-3 RS-3 RS-3 RS-3 RS-3 RS-3 RS-3 RS-3 RS-3 RS-3 RS-3 RS-3 RS-3 RS-3 RS-3 RS-3 RS-3 RS-3 RS-3 RS-3 RS-3 RS-3 RS-3 RS-3 RS-3 RS-3 RS-3 RS-3 RS-3 RS-3 RS-3 RS-3 RS-3 RS-3 RS-3 RS-3 RS-3 RS-3 RS-3 RS-3 RS-3 RS-3 RS-3 RS-3 RS-3 RS-3 RS-3 RS-3 RS-3 RS-3 RS-3 RS-3 RS-3 RS-3 RS-3 RS-3 RS-3 RS-3 RS-3 RS-3 RS-3 RS-3 RS-3 RS-3 RS-3 RS-3 RS-3 RS-3 RS-3 RS-3 RS-3 RS-3 RS-3 RS-3 RS-3 RS-3 RS-3 RS-3 RS-3 RS-3 RS-3 RS-3 RS-3 RS-3 RS-3 RS-3 RS-3 RS-3 RS-3 RS-3 RS-3 RS-3 RS-3 RS-3 RS-3 RS-3 RS-3 RS-3 RS-3 RS-3 RS-3 RS-3 RS-3 RS-3 RS-3 RS-3 RS-3 RS-3 RS-3 RS-3 RS-3 RS-3 RS-3 RS-3 RS-3 RS-3 RS-3 RS-3 RS-3 | 20 WOODLAWN 20 WASHINGTON PARK 20 ENGLEWOOD 20 WASHINGTON PARK 20 WASHINGTON PARK 20 ENGLEWOOD 20 WOODLAWN 20 WOODLAWN 20 WOODLAWN 20 ENGLEWOOD 20 NEW CITY | Unverified | | - |
| 20-22-204-004-0000 20-15-117-009-0000 20-16-117-009-0000 20-16-100-026-0000 20-16-100-026-0000 20-16-120-008-0000 20-16-120-008-0000 20-16-129-043-0000 20-16-129-043-0000 20-16-129-043-0000 20-16-129-077-0000 20-16-102-077-0000 20-16-402-005-0000 20-16-418-007-0000 20-16-418-007-0000 20-16-419-0000 20-16-419-0000 20-16-419-0000 20-16-407-019-0000 20-16-400-019-0000 20-08-124-001-0000 20-08-124-001-0000 20-08-124-001-0000 20-08-125-041-0000 20-08-125-041-0000 20-08-125-041-0000 20-08-125-041-0000 20-08-125-041-0000 20-08-125-041-0000 20-08-125-041-0000 20-08-125-041-0000 20-08-125-041-0000 20-08-125-041-0000 20-08-125-041-0000 20-08-125-041-0000 20-08-125-041-0000 20-08-125-041-0000 20-08-125-041-0000 20-08-125-041-0000 20-08-125-041-0000 20-08-125-041-0000 20-08-125-041-0000 20-08-125-041-0000 20-08-125-06-003-0000 20-08-125-06-003-0000 20-08-125-106-023-0000 20-15-107-017-0000 | 615 E 63RD ST 5743 S PRAIRIE AVE 5800 S PRINCETON AVE 5831 S HALSTED ST 5839 S HALSTED ST 5529 S STEWART AVE 6125 S STEWART AVE 5756 S PERRY AVE 5814 S CALUMET AVE 5814 S CALUMET AVE 5922 S PRINCETON AVE 5922 S PRINCETON AVE 5941 W 59TH PL 6159 S PRINCETON AVE 5945 S PRINCETON AVE 5945 S PRINCETON AVE 50610 S LANGLEY AVE 652 E 63RD ST 330 W 59TH PL 5001 S ASHLAND AVE 5049 S ASHLAND AVE 5049 S ASHLAND AVE 5049 S ASHLAND AVE 5049 S ASHLAND AVE 514 W 51ST ST 4951 S HALSTED ST 4952 S LOOMIS BLVD 4757 S THROOP ST 5221 S ABERDEEN ST 5202 S SANGAMON ST 5325 S SANGAMON ST 5355 S MAY ST 6038 S INDIANA AVE 831 W 53RD PL 4801 S MAGRAN ST 5338 S HALSTED ST 5340 S MAGRAN ST 5340 S D M MARTIN LUTHER KING JR DR 21 E 56TH ST | Owned by City | | B3-3 RM-5 RS-3 C1-2 M1-2 RS-3 RS-3 RS-3 RM-5 RS-3 RS-3 RS-3 RS-3 RS-3 RS-3 RS-3 RS-3 | 20 WOODLAWN 20 WASHINGTON PARK 20 ENGLEWOOD 20 NEW CITY | Unverified | | - |
| 20-22-204-004-0000 20-15-117-009-0000 20-16-117-009-0000 20-16-100-026-0000 20-16-100-026-0000 20-16-120-008-0000 20-16-120-008-0000 20-16-219-043-0000 20-16-219-043-0000 20-16-219-043-0000 20-16-102-097-0000 20-16-400-035-0000 20-16-418-007-0000 20-16-418-007-0000 20-16-418-007-0000 20-16-418-007-0000 20-16-418-007-0000 20-16-418-007-0000 20-16-418-007-0000 20-16-418-007-0000 20-16-418-007-0000 20-16-400-019-0000 20-16-400-019-0000 20-08-124-001-0000 20-08-124-001-0000 20-08-125-041-0000 20-08-125-041-0000 20-08-106-042-0000 20-08-418-021-0000 20-08-418-021-0000 20-08-418-021-0000 20-08-418-021-0000 20-08-418-021-0000 20-08-418-021-0000 20-08-418-021-0000 20-08-418-021-0000 20-08-418-021-0000 20-08-418-021-0000 20-08-418-021-0000 20-08-418-021-0000 20-08-418-021-0000 20-08-418-021-0000 20-08-418-021-0000 20-08-418-021-0000 20-08-418-021-0000 20-08-418-021-0000 20-08-418-021-0000 20-08-418-021-0000 20-08-418-021-0000 20-08-418-021-0000 20-08-418-021-0000 20-08-418-021-0000 20-08-418-021-0000 | 615 E 63RD ST 5743 S PRAIRIE AVE 5800 S PRINCETON AVE 5831 S HALSTED ST 5839 S HALSTED ST 5529 S STEWART AVE 6125 S STEWART AVE 5756 S PERRY AVE 5814 S CALUMET AVE 5814 S CALUMET AVE 5822 S PRINCETON AVE 5922 S PRINCETON AVE 5922 S PRINCETON AVE 4019 S PRINCETON AVE 5045 S PRINCETO | Owned by City | | B3-3 RM-5 RS-3 C1-2 M1-2 RS-3 RS-3 RS-3 RS-3 RS-3 RS-3 RS-3 RS-3 RS-3 RS-3 RS-3 RS-3 RS-3 RS-3 RS-3 RS-3 RS-3 RS-3 RS-3 RS-3 RS-3 RS-3 RS-3 RS-3 RS-3 RS-3 RS-3 RS-3 RS-3 RS-3 RS-3 RS-3 RS-3 RS-3 RS-3 RS-3 RS-3 RS-3 RS-3 RS-3 RS-3 RS-3 RS-3 RS-3 RS-3 RS-3 RS-3 RS-3 RS-3 RS-3 RS-3 RS-3 RS-3 RS-3 RS-3 RS-3 RS-3 RS-3 RS-3 RS-3 RS-3 RS-3 RS-3 RS-3 RS-3 RS-3 RS-3 RS-3 RS-3 RS-3 RS-3 RS-3 RS-3 RS-3 RS-3 RS-3 RS-3 RS-3 RS-3 RS-3 RS-3 RS-3 RS-3 RS-3 RS-3 RS-3 RS-3 RS-3 RS-3 RS-3 RS-3 RS-3 RS-3 RS-3 RS-3 RS-3 RS-3 RS-3 RS-3 RS-3 RS-3 RS-3 RS-3 RS-3 RS-3 RS-3 RS-3 RS-3 RS-3 RS-3 RS-3 RS-3 RS-3 RS-3 RS-3 RS-3 RS-3 RS-3 RS-3 RS-3 RS-3 RS-3 RS-3 RS-3 RS-3 RS-3 RS-3 RS-3 RS-3 RS-3 RS-3 RS-3 RS-3 RS-3 RS-3 RS-3 RS-3 RS-3 RS-3 RS-3 RS-3 RS-3 RS-3 RS-3 RS-3 RS-3 RS-3 RS-3 RS-3 RS-3 RS-3 RS-3 RS-3 RS-3 RS-3 RS-3 RS-3 RS-3 RS-3 RS-3 RS-3 RS-3 RS-3 RS-3 RS-3 RS-3 RS-3 RS-3 RS-3 RS-3 RS-3 RS-3 RS-3 RS-3 RS-3 RS-3 RS-3 RS-3 RS-3 RS-3 RS-3 RS-3 RS-3 RS-3 RS-3 RS-3 RS-3 RS-3 RS-3 RS-3 RS-3 RS-3 RS-3 RS-3 RS-3 RS-3 RS-3 RS-3 RS-3 RS-3 RS-3 RS-3 RS-3 RS-3 RS-3 RS-3 RS-3 RS-3 RS-3 RS-3 RS-3 RS-3 RS-3 RS-3 RS-3 RS-3 RS-3 RS-3 RS-3 RS-3 RS-3 RS-3 RS-3 RS-3 RS-3 RS-3 RS-3 RS-3 RS-3 RS-3 RS-3 RS-3 RS-3 RS-3 RS-3 RS-3 RS-3 RS-3 RS-3 RS-3 RS-3 RS-3 RS-3 RS-3 RS-3 RS-3 RS-3 RS-3 RS-3 RS-3 RS-3 RS-3 RS-3 RS-3 RS-3 RS-3 RS-3 RS-3 RS-3 RS-3 RS-3 RS-3 RS-3 RS-3 RS-3 RS-3 RS-3 RS-3 RS-3 RS-3 RS-3 RS-3 RS-3 RS-3 RS-3 RS-3 RS-3 RS-3 RS-3 RS-3 RS-3 RS-3 RS-3 RS-3 RS-3 RS-3 RS-3 RS-3 RS-3 RS-3 RS-3 RS-3 RS-3 RS-3 RS-3 RS-3 RS-3 RS-3 RS-3 RS-3 RS-3 RS-3 RS-3 RS-3 RS-3 RS-3 RS-3 RS-3 RS-3 RS-3 RS-3 RS-3 RS-3 RS-3 RS-3 RS-3 RS-3 RS-3 RS-3 RS-3 RS-3 RS-3 RS-3 RS-3 RS-3 RS-3 RS-3 RS-3 RS-3 RS-3 RS-3 RS-3 RS-3 RS-3 RS-3 RS-3 | 20 WOODLAWN 20 WASHINGTON PARK 20 ENGLEWOOD 20 NEW CITY 20 NEW CIT | Unverified | | - |
| 20-22-204-004-0000 20-15-117-009-0000 20-16-110-0026-0000 20-16-100-026-0000 20-16-120-008-0000 20-16-120-008-0000 20-16-120-008-0000 20-16-219-043-0000 20-16-219-043-0000 20-16-102-097-0000 20-16-400-035-0000 20-16-402-005-0000 20-16-418-007-0000 20-16-418-007-0000 20-16-418-007-0000 20-15-413-019-0000 20-15-421-031-0000 20-15-421-031-0000 20-15-421-031-0000 20-08-124-001-0000 20-08-124-001-0000 20-08-124-001-0000 20-08-124-001-0000 20-08-121-006-0000 20-08-121-006-0000 20-08-121-006-0000 20-08-121-006-0000 20-08-410-009-0000 20-08-410-009-0000 20-08-410-009-0000 20-08-410-009-0000 20-08-410-009-0000 20-08-410-009-0000 20-08-410-0000 20-08-410-0000 20-08-410-0000 20-08-410-0000 20-08-410-0000 20-08-410-0000 20-08-410-0000 20-08-410-0000 20-08-410-0000 20-08-410-0000 20-08-410-0000 20-08-410-0000 20-08-410-0000 20-08-410-0000 20-08-410-0000 20-08-410-0000 20-08-410-0000 20-08-410-0000 20-08-410-0000 | 615 E 63RD ST 5743 S PRAIRIE AVE 5800 S PRINCETON AVE 5631 S HALSTED ST 5839 S HALSTED ST 5839 S HALSTED ST 5529 S STEWART AVE 6125 S STEWART AVE 6125 S STEWART AVE 6125 S STEWART AVE 5534 S LOWE AVE 5932 S PRINCETON AVE 5941 S CALUMET AVE 5634 S LOWE AVE 5922 S PRINCETON AVE 341 W 59TH PL 6159 S PRINCETON AVE 346 W 60TH PL 6110 S LANGLEY AVE 652 E 63RD ST 330 W 59TH PL 5001 S ASHLAND AVE 5049 S ASHLAND AVE 5049 S ASHLAND AVE 1514 W 515T ST 4951 S HALSTED ST 4951 S HALSTED ST 1222 W 52ND ST 5221 S ABERDEEN ST 5202 S SANGAMON ST 5355 S MAY ST 6338 S INDIANA AVE 831 W 53RD PL 4801 S MORGAN ST 5338 S HALSTED ST 5540 S DR MARTIN LUTHER KING JR DR 21 E 56TH ST 5101 S MAY ST 5101 S MAY ST 5101 S MARY ST 5101 S MARY ST | Owned by City | | B3-3 RM-5 RS-3 C1-2 M1-2 RS-3 RS-3 RS-3 RS-3 RS-3 RS-3 RS-3 RS-3 | 20 WOODLAWN 20 WASHINGTON PARK 20 ENGLEWOOD 20 ENGLEWOOD 20 ENGLEWOOD 20 ENGLEWOOD 20 ENGLEWOOD 20 ENGLEWOOD 20 WASHINGTON PARK 20 ENGLEWOOD 20 NEW CITY | Unverified | | - |
| 20-22-204-004-0000 20-15-117-009-0000 20-16-110-0026-0000 20-16-100-0026-0000 20-16-120-008-0000 20-16-120-008-0000 20-16-120-0010000 20-16-129-003-0000 20-16-129-003-0000 20-16-129-003-0000 20-16-129-003-0000 20-16-102-007-0000 20-16-402-005-0000 20-16-418-007-0000 20-16-418-007-0000 20-16-418-007-0000 20-16-418-007-0000 20-16-418-007-0000 20-16-418-007-0000 20-16-418-007-0000 20-16-418-007-0000 20-16-418-007-0000 20-16-418-007-0000 20-16-418-007-0000 20-16-418-009-0000 20-16-418-009-0000 20-18-12-018-0000 20-08-112-0000 20-08-112-0000 20-08-112-0000 20-08-112-0000 20-08-112-0000 20-08-112-0000 20-08-112-0000 20-08-112-0000 20-08-112-0000 20-08-112-0000 20-08-112-0000 20-08-112-0000 20-08-112-0000 20-08-112-0000 20-08-112-0000 20-08-112-0000 20-08-112-0000 20-08-112-0000 20-08-112-0000 20-08-112-0000 20-08-112-0000 20-08-112-0000 20-08-112-0000 20-08-112-0000 20-08-112-0000 20-08-112-0000 20-08-112-0000 20-08-112-0000 20-08-112-0010000 20-08-112-0010000 20-08-112-0010000 20-08-112-0010000 20-08-112-0010000 | 615 E 63RD ST 5743 S PRAIRIE AVE 5800 S PRINCETON AVE 5831 S HALSTED ST 5839 S HALSTED ST 5529 S STEWART AVE 6125 S STEWART AVE 5756 S PERRY AVE 5814 S CALUMET AVE 5814 S CALUMET AVE 5922 S PRINCETON AVE 5922 S PRINCETON AVE 5941 W 59TH PL 6159 S PRINCETON AVE 5945 S PRINCETON AVE 5945 S PRINCETON AVE 5040 S ASHLAND AVE 5040 S ASHLAND AVE 5049 S ASHLAND AVE 5151 W 515T ST 4951 S HALSTED ST 4951 S HALSTED ST 5201 S SANGAMON ST 5201 S ASHCAND ST 5202 S SANGAMON ST 5303 S INDIANA AVE 831 W 53RD PL 831 S HALSTED ST 6038 S INDIANA AVE 831 W 53RD PL 831 S MORGAN ST 5338 S HALSTED ST 5338 S HALSTED ST 5338 S HALSTED ST 5340 S DR MARTIN LUTHER KING JR DR 21 E 56TH ST 5101 S MAY ST 5110 W 51ST ST | Owned by City | | B3-3 RM-5 RS-3 C1-2 M1-2 RS-3 RS-3 RS-3 RS-3 RS-3 RS-3 RS-3 RS-3 | 20 WOODLAWN 20 WASHINGTON PARK 20 ENGLEWOOD 20 NEW CITY | Unverified | | - |
| 20-22-204-004-0000 20-15-117-009-0000 20-16-117-009-0000 20-16-100-026-0000 20-16-100-026-0000 20-16-120-008-0000 20-16-120-008-0000 20-16-219-043-0000 20-16-219-043-0000 20-16-219-043-0000 20-16-418-007-0000 20-16-418-007-0000 20-16-418-007-0000 20-16-418-007-0000 20-16-418-007-0000 20-16-418-007-0000 20-16-418-007-0000 20-16-418-007-0000 20-16-418-007-0000 20-16-418-007-0000 20-16-418-007-0000 20-16-418-007-0000 20-16-418-007-0000 20-16-400-019-0000 20-16-400-019-0000 20-08-124-001-0000 20-08-124-001-0000 20-08-125-041-0000 20-08-106-042-0000 20-08-412-022-0000 20-08-412-022-0000 20-08-412-022-0000 20-08-412-010-0000 20-08-412-010-0000 20-08-412-010-0000 20-08-412-010-0000 20-08-412-010-0000 20-08-412-010-0000 20-08-412-011-0000 20-08-412-011-0000 20-08-412-011-0000 20-08-412-011-0000 20-08-412-011-0000 20-08-412-011-0000 20-08-412-011-0000 20-08-412-011-0000 20-08-412-011-0000 20-08-412-012-0000 20-08-412-012-0000 20-08-412-012-0000 20-08-412-012-0000 20-08-412-012-0000 20-08-412-012-0000 20-08-412-012-0000 20-08-412-012-0000 20-08-412-012-0000 20-08-412-012-0000 20-08-412-012-0000 20-08-412-012-0000 20-08-412-012-0000 20-08-412-012-0000 20-08-412-012-0000 20-08-412-012-0000 20-08-412-012-0000 20-08-412-012-0000 20-08-412-012-0000 20-08-412-012-0000 20-08-412-012-0000 20-08-412-012-0000 20-08-412-012-0000 20-08-412-012-0000 20-08-412-012-0000 20-08-412-012-0000 20-08-412-012-0000 20-08-412-012-0000 20-08-412-012-0000 20-08-412-012-0000 20-08-412-012-0000 20-08-412-012-0000 20-08-412-012-0000 20-08-412-012-0000 20-08-412-012-0000 20-08-412-012-0000 20-08-412-012-0000 20-08-412-012-0000 20-08-412-012-0000 20-08-412-012-0000 20-08-412-012-0000 20-08-412-012-0000 | 615 E 63RD ST 5743 S PRAIRIE AVE 5800 S PRINCETON AVE 5831 S HALSTED ST 5839 S HALSTED ST 5529 S STEWART AVE 6125 S STEWART AVE 5756 S PERRY AVE 5814 S CALUMET AVE 5814 S CALUMET AVE 5822 S PRINCETON AVE 5834 S PRINCETON AVE 5834 S PRINCETON AVE 5834 NOWER STEPPER STEPP | Owned by City | | B3-3 RM-5 RS-3 C1-2 M1-2 RS-3 RS-3 RS-3 RS-3 RS-3 RS-3 RS-3 RS-3 | 20 WOODLAWN 20 WASHINGTON PARK 20 ENGLEWOOD 20 NEW CITY 20 WASHINGTON PARK 20 WASHINGTON PARK 20 WASHINGTON PARK 20 WASHINGTON PARK 20 NEW CITY | Unverified | | - |
| 20-22-204-004-0000 20-15-117-009-0000 20-16-117-009-0000 20-16-100-026-0000 20-16-100-026-0000 20-16-120-008-0000 20-16-120-008-0000 20-16-219-043-0000 20-16-219-043-0000 20-16-219-043-0000 20-16-418-007-0000 20-16-418-007-0000 20-16-418-007-0000 20-16-418-007-0000 20-16-418-007-0000 20-16-418-007-0000 20-16-418-007-0000 20-16-418-007-0000 20-16-418-007-0000 20-16-418-007-0000 20-16-418-007-0000 20-16-418-007-0000 20-16-418-007-0000 20-16-400-019-0000 20-16-400-019-0000 20-08-124-001-0000 20-08-124-001-0000 20-08-125-041-0000 20-08-106-042-0000 20-08-412-022-0000 20-08-412-022-0000 20-08-412-022-0000 20-08-412-010-0000 20-08-412-010-0000 20-08-412-010-0000 20-08-412-010-0000 20-08-412-010-0000 20-08-412-010-0000 20-08-412-011-0000 20-08-412-011-0000 20-08-412-011-0000 20-08-412-011-0000 20-08-412-011-0000 20-08-412-011-0000 20-08-412-011-0000 20-08-412-011-0000 20-08-412-011-0000 20-08-412-012-0000 20-08-412-012-0000 20-08-412-012-0000 20-08-412-012-0000 20-08-412-012-0000 20-08-412-012-0000 20-08-412-012-0000 20-08-412-012-0000 20-08-412-012-0000 20-08-412-012-0000 20-08-412-012-0000 20-08-412-012-0000 20-08-412-012-0000 20-08-412-012-0000 20-08-412-012-0000 20-08-412-012-0000 20-08-412-012-0000 20-08-412-012-0000 20-08-412-012-0000 20-08-412-012-0000 20-08-412-012-0000 20-08-412-012-0000 20-08-412-012-0000 20-08-412-012-0000 20-08-412-012-0000 20-08-412-012-0000 20-08-412-012-0000 20-08-412-012-0000 20-08-412-012-0000 20-08-412-012-0000 20-08-412-012-0000 20-08-412-012-0000 20-08-412-012-0000 20-08-412-012-0000 20-08-412-012-0000 20-08-412-012-0000 20-08-412-012-0000 20-08-412-012-0000 20-08-412-012-0000 20-08-412-012-0000 20-08-412-012-0000 20-08-412-012-0000 | 615 E 63RD ST 5743 S PRAIRIE AVE 5800 S PRINCETON AVE 5831 S HALSTED ST 5839 S HALSTED ST 5529 S STEWART AVE 6125 S STEWART AVE 5756 S PERRY AVE 5814 S CALUMET AVE 5814 S CALUMET AVE 5922 S PRINCETON AVE 5922 S PRINCETON AVE 5941 W 59TH PL 6159 S PRINCETON AVE 5945 S PRINCETON AVE 5945 S PRINCETON AVE 5040 S ASHLAND AVE 5040 S ASHLAND AVE 5049 S ASHLAND AVE 5151 W 515T ST 4951 S HALSTED ST 4951 S HALSTED ST 5201 S SANGAMON ST 5201 S ASHCAND ST 5202 S SANGAMON ST 5303 S INDIANA AVE 831 W 53RD PL 831 S HALSTED ST 6038 S INDIANA AVE 831 W 53RD PL 831 S MORGAN ST 5338 S HALSTED ST 5338 S HALSTED ST 5338 S HALSTED ST 5340 S DR MARTIN LUTHER KING JR DR 21 E 56TH ST 5101 S MAY ST 5110 W 51ST ST | Owned by City | | B3-3 RM-5 RS-3 C1-2 M1-2 RS-3 RS-3 RS-3 RS-3 RS-3 RS-3 RS-3 RS-3 | 20 WOODLAWN 20 WASHINGTON PARK 20 ENGLEWOOD 20 NEW CITY | Unverified | | - |
| 20-22-204-004-0000 20-15-117-009-0000 20-16-110-0026-0000 20-16-100-026-0000 20-16-120-008-0000 20-16-120-008-0000 20-16-120-008-0000 20-16-129-013-0000 20-16-129-013-0000 20-16-102-097-0000 20-16-102-097-0000 20-16-400-035-0000 20-16-418-007-0000 20-16-418-007-0000 20-16-418-007-0000 20-16-418-007-0000 20-15-413-019-0000 20-15-413-019-0000 20-15-421-031-0000 20-16-400-039-0000 20-18-141-001-0000 20-08-124-001-0000 20-08-124-001-0000 20-08-124-001-0000 20-08-121-004-0000 20-08-121-004-0000 20-08-412-002-0000 20-08-410-009-0000 20-08-410-009-0000 20-08-410-009-0000 20-08-410-009-0000 20-08-410-009-0000 20-08-410-009-0000 20-08-410-009-0000 20-08-410-009-0000 20-08-410-009-0000 20-08-410-009-0000 20-08-410-009-0000 20-08-410-009-0000 20-08-410-009-0000 20-08-410-009-0000 20-08-410-0000 20-08-410-0000 20-08-410-0000 20-08-410-0000 20-08-410-0000 20-08-410-0000 20-08-410-0000 20-08-410-0000 20-08-410-0000 20-08-410-0000 20-08-410-0000 20-08-410-0000 20-08-410-0000 20-08-410-0000 20-08-410-0000 20-08-410-0000 20-08-410-0000 20-08-410-0000 20-08-410-0000 20-08-410-0000 20-08-410-0000 20-08-410-0000 20-08-410-0000 20-08-410-0000 20-08-410-0000 20-08-410-0000 20-08-410-0000 20-08-410-0000 20-08-410-0000 | 615 E 63RD ST 5743 S PRAIRIE AVE 5800 S PRINCETON AVE 5831 S HALSTED ST 5839 S HALSTED ST 5529 S STEWART AVE 6125 S STEWART AVE 5756 S PERRY AVE 5814 S CALUMET AVE 5814 S CALUMET AVE 5822 S PRINCETON AVE 5834 S PRINCETON AVE 5834 S PRINCETON AVE 5834 NOWER STEPPER STEPP | Owned by City | | B3-3 RM-5 RS-3 C1-2 M1-2 RS-3 RS-3 RS-3 RS-3 RS-3 RS-3 RS-3 RS-3 | 20 WOODLAWN 20 WASHINGTON PARK 20 ENGLEWOOD 20 NEW CITY 20 WASHINGTON PARK 20 WASHINGTON PARK 20 WASHINGTON PARK 20 WASHINGTON PARK 20 NEW CITY | Unverified | | - |
| 20-22-204-004-0000 20-15-117-009-0000 20-16-110-0026-0000 20-16-100-026-0000 20-16-120-008-0000 20-16-120-008-0000 20-16-120-008-0000 20-16-129-043-0000 20-16-129-043-0000 20-15-123-013-0000 20-16-129-077-0000 20-16-102-077-0000 20-16-418-007-0000 20-16-418-007-0000 20-16-418-007-0000 20-16-418-007-0000 20-16-418-007-0000 20-16-418-007-0000 20-16-418-007-0000 20-16-418-007-0000 20-16-418-007-0000 20-16-418-007-0000 20-16-418-007-0000 20-16-418-007-0000 20-16-418-019-0000 20-16-400-019-0000 20-16-400-019-0000 20-08-112-001-0000 20-08-112-001-0000 20-08-112-001-0000 20-08-110-010-0000 20-08-110-010-0000 20-08-110-010-0000 20-08-110-010-0000 20-08-110-010-0000 20-08-110-010-0000 20-08-110-010-0000 20-08-110-010-0000 20-08-110-010-0000 20-08-110-010-0000 20-08-110-010-0000 20-08-110-010-0000 20-08-110-010-0000 20-08-110-010-0000 20-08-110-010-0000 20-08-110-010-0000 20-08-110-010-0000 20-08-110-010-0000 20-08-110-010-0000 20-08-110-010-0000 20-08-110-010-0000 20-08-110-010-0000 20-08-110-010-0000 20-08-110-010-0000 20-08-110-010-0000 20-08-110-010-0000 20-08-110-010-0000 20-08-110-010-0000 20-08-110-010-0000 20-08-110-010-0000 20-08-110-010-0000 20-08-110-010-0000 20-08-110-010-0000 20-08-110-010-0000 20-08-110-010-0000 20-08-110-010-0000 20-08-110-010-0000 20-08-110-010-0000 20-08-110-010-0000 20-08-110-010-0000 20-08-110-010-0000 20-08-110-010-0000 20-08-110-010-0000 20-08-110-010-0000 20-08-110-010-0000 20-08-110-010-0000 20-08-110-010-0000 20-08-110-010-0000 20-08-110-010-0000 20-08-110-010-0000 20-08-110-010-0000 20-08-110-010-0000 20-08-110-010-0000 20-08-110-010-0000 20-08-110-010-0000 20-08-110-010-0000 20-08-110-010-0000 20-08-110-010-0000 20-08-110-010-0000 20-08-110-010-0000 20-08-110-010-0000 20-08-110-010-0000 20-08-110-010-0000 20-08-110-010-0000 20-08-110-010-0000 20-08-110-010-0000 20-08-110-010-0000 20-08-110-010-0000 20-08-110-010-0000 20-08-110-010-0000 20-08-110-010-0000 | 615 E 63RD ST 5743 S PRAIRIE AVE 5800 S PRINCETON AVE 5631 S HALSTED ST 5839 S HALSTED ST 5839 S TEWART AVE 6125 S STEWART AVE 6125 S STEWART AVE 6125 S STEWART AVE 6125 S STEWART AVE 5814 S CALUMET AVE 5834 S LOWE AVE 5922 S PRINCETON AVE 5941 S PRINCETON AVE 341 W 59TH PL 6139 S PRINCETON AVE 5945 S PRINCETON AVE 5945 S PRINCETON AVE 5945 S PRINCETON AVE 5045 S PRINCETON AVE 5045 S ASHLAND AVE 5049 S ASHLAND AVE 5049 S ASHLAND AVE 5049 S ASHLAND AVE 5141 W 515T ST 4951 S HALSTED ST 4951 S HALSTED ST 5221 S ABERDEEN ST 5222 S SANGAMON ST 5355 S MAY ST 5038 S INDIANA AVE 831 W 53RD PL 4801 S MORGAN ST 5338 S HALSTED ST 5540 S OR MARTIN LUTHER KING JR DR 21 E 56TH ST 5101 S MAY ST | Owned by City | | B3-3 RM-5 RS-3 C1-2 M1-2 RS-3 RS-3 RS-3 RS-3 RS-3 RS-3 RS-3 RS-3 | 20 WOODLAWN 20 WASHINGTON PARK 20 ENGLEWOOD 20 ENGLEWOOD 20 ENGLEWOOD 20 ENGLEWOOD 20 ENGLEWOOD 20 WASHINGTON PARK 20 ENGLEWOOD 20 NEW CITY | Unverified | | - |
| 20-22-204-004-0000 20-15-117-009-0000 20-16-117-009-0000 20-16-100-026-0000 20-16-100-026-0000 20-16-120-008-0000 20-16-120-008-0000 20-16-219-043-0000 20-16-219-043-0000 20-16-219-043-0000 20-16-418-017-0000 20-16-418-007-0000 20-16-418-007-0000 20-16-418-007-0000 20-16-418-007-0000 20-16-418-007-0000 20-16-418-007-0000 20-16-418-019-0000 20-16-419-010-0000 20-16-419-010-0000 20-16-419-010-0000 20-16-419-010-0000 20-16-419-010-0000 20-16-419-010-0000 20-16-419-010-0000 20-16-419-010-0000 20-08-12-011-0000 20-08-12-011-0000 20-08-12-011-0000 20-08-110-010-0000 20-08-110-010-0000 20-08-110-010-0000 20-08-110-010-0000 20-08-110-010-0000 20-08-110-010-0000 20-08-110-010-0000 20-08-110-010-0000 20-08-110-010-0000 20-08-110-010-0000 20-08-110-010-0000 20-08-110-010-0000 20-08-110-010-0000 20-08-110-010-0000 20-08-12-010-0000 20-08-12-010-0000 20-08-12-010-0000 20-08-12-010-0000 20-08-12-010-0000 20-08-12-010-0000 20-08-12-010-0000 20-08-12-010-0000 20-08-12-010-0000 20-08-12-010-0000 20-08-12-010-0000 20-08-12-010-0000 20-08-12-010-0000 20-08-12-010-0000 20-08-12-010-0000 20-08-12-010-0000 20-08-12-010-0000 20-08-12-010-0000 20-08-12-010-0000 20-08-12-010-0000 20-08-12-010-0000 20-08-12-010-0000 20-08-12-010-0000 20-08-12-010-0000 20-08-12-010-0000 20-08-12-010-0000 20-08-12-010-0000 20-08-12-010-0000 20-08-12-010-0000 20-08-12-010-0000 20-08-12-010-0000 20-08-12-010-0000 20-08-12-010-0000 20-08-12-010-0000 20-08-12-010-0000 20-08-12-010-0000 20-08-12-010-0000 20-08-12-010-0000 20-08-12-010-0000 20-08-12-010-0000 20-08-12-010-0000 20-08-12-010-0000 20-08-12-010-0000 20-08-12-010-0000 20-08-12-010-0000 20-08-12-010-0000 20-08-12-010-0000 20-08-12-010-0000 20-08-12-010-0000 20-08-12-010-0000 20-08-12-010-0000 20-08-12-010-0000 20-08-12-010-0000 20-08-12-010-0000 20-08-12-010-0000 20-08-12-010-0000 20-08-12-010-0000 20-08-12-010-0000 | 615 E 63RD ST 5743 S PRAIRIE AVE 5800 S PRINCETON AVE 5831 S HALSTED ST 5839 S HALSTED ST 5529 S STEWART AVE 6125 S STEWART AVE 5756 S PERRY AVE 5814 S CALUMET AVE 5814 S CALUMET AVE 5822 S PRINCETON AVE 5834 S COMPANY 5834 S PRINCETON AVE 5834 S PRINCETON AVE 5834 S PRINCETON AVE 5836 S PRINCETON AVE 5836 S PRINCETON AVE 5836 S PRINCETON AVE 5845 S PRINCETON AVE 5846 W SOTH PL 5851 S ASHLAND AVE 5841 S PRINCETON S S S S S S S S S S S S S S S S S S S | Owned by City | | B3-3 RM-5 RS-3 C1-2 M1-2 RS-3 RS-3 RS-3 RS-3 RS-3 RS-3 RS-3 RS-3 | 20 WOODLAWN 20 WASHINGTON PARK 20 ENGLEWOOD 20 WOODLAWN 20 WOODLAWN 20 WOODLAWN 20 ENGLEWOOD 20 NEW CITY | Unverified | | - |
| 20-22-204-004-0000 20-15-117-009-0000 20-16-110-0026-0000 20-16-120-008-0000 20-16-120-008-0000 20-16-120-008-0000 20-16-120-008-0000 20-16-129-003-0000 20-16-219-003-0000 20-16-102-097-0000 20-16-400-035-0000 20-16-402-005-0000 20-16-418-007-0000 20-16-418-007-0000 20-16-418-007-0000 20-15-413-019-0000 20-15-413-019-0000 20-15-421-031-0000 20-15-421-031-0000 20-08-124-001-0000 20-08-124-001-0000 20-08-124-001-0000 20-08-121-001-0000 20-08-121-001-0000 20-08-121-001-0000 20-08-121-001-0000 20-08-121-001-0000 20-08-121-001-0000 20-08-121-001-0000 20-08-121-001-0000 20-08-121-001-0000 20-08-121-001-0000 20-08-121-001-0000 20-08-121-001-0000 20-08-121-001-0000 20-08-121-001-0000 20-08-121-001-0000 20-08-121-001-0000 20-08-121-001-0000 20-08-121-001-0000 20-08-121-001-0000 20-08-121-001-0000 20-08-121-001-0000 20-08-121-001-0000 20-08-121-001-0000 20-08-121-001-0000 20-08-121-001-0000 20-08-121-001-0000 20-08-121-001-0000 20-08-121-001-0000 20-08-121-001-0000 20-08-121-001-0000 20-08-121-001-0000 20-08-121-001-0000 20-08-121-0000 20-08-121-0000 20-08-121-0000 20-08-121-0000 | 615 E 63RD ST 5743 S PRAIRIE AVE 5800 S PRINCETON AVE 5631 S HALSTED ST 5839 S HALSTED ST 5839 S HALSTED ST 5839 S FREWART AVE 6125 S STEWART AVE 6125 S STEWART AVE 6125 S STEWART AVE 5134 S CALUMET AVE 5634 S LOWE AVE 9922 S PRINCETON AVE 341 W 59TH PL 6139 S PRINCETON AVE 341 W 59TH PL 6139 S PRINCETON AVE 346 W 60TH PL 6110 S LANGLEY AVE 652 E 63RD ST 330 W 59TH PL 5001 S ASHLAND AVE 5049 S ASHLAND AVE 5049 S ASHLAND AVE 1514 W 515T ST 4951 S HALSTED ST 4951 S HALSTED ST 5221 S ABREDEEN ST 5202 S SANGAMON ST 5355 S MAY ST 5038 S INDIANA AVE 831 W 53RD PL 4801 S MORGAN ST 5358 S HALSTED ST 5540 S DR MARTIN LUTHER KING JR DR 21 E 56TH ST 5101 S MAY ST 5110 W 515T ST 5152 S CARPENTER ST 5156 S CARPENTER ST 5156 S CARPENTER ST 5156 S CARPENTER ST 5363 S MA MARTIN LUTHER KING JR DR 5919 S WABASSH AVE | Owned by City | | B3-3 RM-5 RS-3 C1-2 M1-2 RS-3 RS-3 RS-3 RS-3 RS-3 RS-3 RS-3 RS-3 | 20 WOODLAWN 20 WASHINGTON PARK 20 ENGLEWOOD 20 ENGLEWOOD 20 ENGLEWOOD 20 ENGLEWOOD 20 ENGLEWOOD 20 ENGLEWOOD 20 WASHINGTON PARK 20 ENGLEWOOD 20 NEW CITY 20 N | Unverified | | - |
| 20-22-204-004-0000 20-15-117-009-0000 20-16-110-0026-0000 20-16-100-026-0000 20-16-120-008-0000 20-16-120-008-0000 20-16-120-008-0000 20-16-415-012-0000 20-16-415-012-0000 20-16-415-012-0000 20-16-413-013-0000 20-16-413-007-0000 20-16-418-007-0000 20-16-418-007-0000 20-16-418-007-0000 20-16-418-007-0000 20-16-418-007-0000 20-16-418-007-0000 20-16-418-007-0000 20-16-418-007-0000 20-16-418-007-0000 20-16-418-007-0000 20-16-418-007-0000 20-16-418-007-0000 20-16-418-019-0000 20-16-418-019-0000 20-16-418-019-0000 20-16-418-019-0000 20-08-112-018-018-018-018-018-018-018-018-018-018 | 615 E 63RD ST 5743 S PRAIRIE AVE 5800 S PRINCETON AVE 5831 S HALSTED ST 5839 S HALSTED ST 5529 S STEWART AVE 6125 S STEWART AVE 6125 S STEWART AVE 5756 S PERRY AVE 5814 S CALUMET AVE 5814 S CALUMET AVE 5824 S LOWE AVE 5922 S PRINCETON AVE 5941 W 59TH PL 6139 S PRINCETON AVE 5945 S PRINCETON AVE 5945 S PRINCETON AVE 5945 S PRINCETON AVE 5945 S PRINCETON AVE 5045 S PRINCETON AVE 5047 S | Owned by City Ow | | B3-3 RM-5 RS-3 C1-2 M1-2 RS-3 RS-3 RS-3 RS-3 RS-3 RS-3 RS-3 RS-3 | 20 WOODLAWN 20 WASHINGTON PARK 20 ENGLEWOOD 20 WOODLAWN 20 WOODLAWN 20 WOODLAWN 20 WOODLAWN 20 WOODLAWN 20 ENGLEWOOD 20 NEW CITY | Unverified | | - |
| 20-22-204-004-0000 20-15-117-009-0000 20-16-117-009-0000 20-16-100-026-0000 20-16-100-026-0000 20-16-120-008-0000 20-16-120-008-0000 20-16-415-012-0000 20-16-415-012-0000 20-16-415-012-0000 20-16-413-0000 20-16-4102-035-0000 20-16-418-007-0000 20-16-418-007-0000 20-16-418-007-0000 20-16-418-007-0000 20-16-418-007-0000 20-16-418-019-0000 20-16-418-019-0000 20-16-418-019-0000 20-16-400-019-0000 20-16-400-019-0000 20-16-400-019-0000 20-08-125-041-0000 20-08-125-041-0000 20-08-125-041-0000 20-08-125-041-0000 20-08-125-041-0000 20-08-106-042-0000 20-08-106-042-0000 20-08-106-042-0000 20-08-106-042-0000 20-08-106-042-0000 20-08-106-042-0000 20-08-106-042-0000 20-08-106-042-0000 20-08-106-042-0000 20-08-106-042-0000 20-08-106-042-0000 20-08-106-042-0000 20-08-106-042-0000 20-08-106-042-0000 20-08-106-042-0000 20-08-11-010-0000 20-08-11-010-0000 20-08-11-010-0000 20-08-11-010-0000 20-08-11-010-0000 20-08-11-010-0000 20-08-11-010-0000 20-08-11-010-0000 20-08-11-010-0000 20-08-11-010-0000 20-08-11-010-0000 20-08-11-010-0000 20-08-11-010-0000 20-08-11-010-0000 20-08-11-010-0000 20-08-11-010-0000 20-08-11-010-0000 20-08-11-010-0000 20-08-11-010-0000 20-08-11-0000 20-08-11-0000 20-08-11-0000 20-08-11-0000 20-08-11-0000 20-08-11-0000 20-08-11-0000 20-08-11-0000 20-08-11-0000 20-08-11-0000 20-08-11-0000 20-08-11-0000 20-08-11-0000 20-08-11-0000 20-08-11-0000 20-08-11-0000 20-08-11-0000 20-08-11-0000 | 615 E 63RD ST 5743 S PRAIRIE AVE 5800 S PRINCETON AVE 5831 S HALSTED ST 5839 S HALSTED ST 5529 S STEWART AVE 6125 S STEWART AVE 5756 S PERRY AVE 5814 S CALUMET AVE 5814 S CALUMET AVE 5834 S LOWE AVE 5922 S PRINCETON AVE 5941 S PRINCETON AVE 5945 S PRINCETON AVE 5947 S THADORY 5949 S ASHLAND AVE 5951 S ANGAND ST 5202 S SANGAMON ST 5355 S RMAY ST 5038 S INDIAMA AVE 831 W 53RD PL 4801 S MORGAN ST 5355 MAY ST 510 M SARD PL 4801 S MORGAN ST 5353 S HALSTED ST 5540 S DR MARTIN LUTHER KING JR DR 5152 S CARPENTER ST 5005 S ADA ST 5353 S HALSTED ST 5824 S DR MARTIN LUTHER KING JR DR 5919 S WARASH AVE 920 W 51ST PL | Owned by City | | B3-3 RM-5 RS-3 C1-2 M1-2 RS-3 RS-3 RS-3 RS-3 RS-3 RS-3 RS-3 RS-3 | 20 WOODLAWN 20 WASHINGTON PARK 20 ENGLEWOOD 20 WASHINGTON PARK 20 ENGLEWOOD 20 WOODLAWN 20 WOODLAWN 20 WOODLAWN 20 ENGLEWOOD 20 NEW CITY 20 NEW C | Unverified | | - |
| 20-22-204-004-0000 20-15-117-009-0000 20-16-110-0026-0000 20-16-100-0026-0000 20-16-120-008-0000 20-16-120-008-0000 20-16-120-0010000 20-16-415-012-0000 20-16-415-012-0000 20-16-415-012-0000 20-16-412-007-0000 20-16-412-007-0000 20-16-412-007-0000 20-16-412-007-0000 20-16-413-007-0000 20-16-413-007-0000 20-16-413-019-0000 20-16-413-019-0000 20-16-407-019-0000 20-16-407-019-0000 20-16-407-019-0000 20-16-407-019-0000 20-16-407-019-0000 20-16-407-019-0000 20-16-407-019-0000 20-16-407-019-0000 20-16-407-019-0000 20-16-407-019-0000 20-16-407-019-0000 20-16-407-019-0000 20-12-019-011-0000 20-08-110-019-0000 20-08-110-019-0000 20-08-110-019-0000 20-08-110-019-0000 20-08-110-019-0000 20-08-110-019-0000 20-08-110-019-0000 20-08-110-010-0000 20-08-110-010-0000 20-08-110-010-0000 20-08-110-010-0000 20-08-110-010-0000 20-08-110-010-0000 20-08-110-010-0000 20-08-110-010-0000 20-08-110-010-0000 20-08-110-010-0000 20-08-110-010-0000 20-08-110-010-0000 20-08-110-010-0000 20-08-110-010-0000 20-15-110-010-0000 20-15-110-010-0000 20-15-110-010-0000 20-15-110-010-0000 20-15-110-010-0000 20-15-110-010-0000 20-15-110-010-0000 20-15-110-010-0000 20-15-110-010-0000 20-15-110-010-0000 20-15-110-010-0000 20-15-110-010-0000 20-15-110-010-0000 20-15-110-010-0000 20-15-110-010-0000 20-15-110-010-0000 20-15-110-010-0000 20-15-110-010-0000 20-15-110-010-0000 20-15-110-010-0000 20-15-110-010-0000 20-15-110-010-0000 20-15-110-010-0000 20-15-110-010-0000 20-15-110-010-0000 20-15-110-010-0000 20-15-110-010-0000 20-15-110-010-0000 20-15-110-010-0000 20-15-110-010-0000 20-15-110-010-0000 20-15-110-010-0000 20-15-110-010-0000 20-15-110-010-0000 20-15-110-010-0000 20-15-110-010-0000 20-15-110-010-0000 20-15-110-010-0000 20-15-110-010-0000 20-15-110-010-0000 20-15-110-010-0000 20-15-110-010-0000 20-15-110-010-0000 20-15-110-010-0000 20-15-110-010-0000 20-15-110-010-0000 20-15-110-010-0000 20-15-110-010-0000 20-15-110-0000 20-15-110-0000 20-15-110-0000 20-15-110-0000 | 615 E 63RD ST 5743 S PRAIRIE AVE 5800 S PRINCETON AVE 5831 S HALSTED ST 5839 S HALSTED ST 5529 S STEWART AVE 6125 S STEWART AVE 6125 S STEWART AVE 5756 S PERRY AVE 5814 S CALUMET AVE 5814 S PRINCETON AVE 5815 S PRINCETON AVE 5815 S PRINCETON AVE 5816 S PRINCETON AVE 5810 S ASHLAND AVE 5810 S ASHLAND AVE 5810 S ASHLAND AVE 5810 S ASHLAND AVE 5811 S ASHLAND AVE 5812 S CARPENTER ST 5812 S CARPENTER ST 5813 S ASHLAND AVE 5813 S ASHLAND AVE 5813 S ASHLAND AVE 5813 S ASHLAND AVE 5814 S ASHLAND AVE 5815 S MARS ST 5824 S DR MARTIN LUTHER KING JR DR 5819 S WARBASH AVE 5820 W S SIST PL 5818 S HALSTED ST | Owned by City Ow | | B3-3 RM-5 RS-3 C1-2 M1-2 RS-3 RS-3 RS-3 RS-3 RS-3 RS-3 RS-3 RS-3 | 20 WOODLAWN 20 WASHINGTON PARK 20 ENGLEWOOD 20 NEW CITY | Unverified | | - |
| 20-22-204-004-0000 20-15-117-009-0000 20-16-100-026-0000 20-16-100-026-0000 20-16-120-008-0000 20-16-120-008-0000 20-16-120-008-0000 20-16-129-043-0000 20-16-129-043-0000 20-16-129-043-0000 20-16-129-043-0000 20-16-129-077-0000 20-16-129-077-0000 20-16-139-007-0000 20-16-139-007-0000 20-16-139-007-0000 20-16-139-007-0000 20-16-139-007-0000 20-16-139-0000 20-16-139-0000 20-16-139-0000 20-16-139-0000 20-16-139-0000 20-16-139-0000 20-16-139-0000 20-16-139-0000 20-16-139-0000 20-16-139-0000 20-11-008-0000 20-08-129-010-0000 20-08-129-010-0000 20-08-129-010-0000 20-08-129-010-0000 20-08-129-010-0000 20-08-129-010-0000 20-08-129-010-0000 20-08-129-010-0000 20-08-129-010-0000 20-08-129-010-0000 20-08-129-010-0000 20-08-129-010-0000 20-08-129-010-0000 20-08-129-010-0000 20-08-129-010-0000 20-08-129-010-0000 20-08-129-010-0000 20-08-129-010-0000 20-08-129-010-0000 20-08-129-010-0000 20-08-139-010-0000 20-08-139-010-0000 20-08-139-010-0000 20-08-139-010-0000 20-08-139-010-0000 20-08-139-010-0000 20-08-139-010-0000 20-08-139-010-0000 20-08-139-010-0000 20-08-139-010-0000 20-08-139-010-0000 20-08-139-010-0000 20-08-139-010-0000 20-08-139-010-0000 20-08-139-010-0000 20-08-139-010-0000 20-08-139-010-0000 20-08-139-010-0000 20-08-139-010-0000 20-08-139-010-0000 20-08-139-010-0000 20-08-139-010-0000 20-08-139-010-0000 20-08-139-010-0000 20-08-139-010-0000 20-08-139-010-0000 20-08-139-010-0000 20-08-139-010-0000 20-08-139-010-0000 20-08-139-010-0000 20-08-139-010-0000 20-08-139-010-0000 20-08-139-010-0000 20-08-139-010-0000 20-08-139-010-0000 20-08-139-010-0000 20-08-139-010-0000 20-08-139-010-0000 20-08-139-010-0000 20-08-139-010-0000 20-08-139-010-0000 20-08-139-010-0000 20-08-139-010-0000 20-08-139-010-0000 20-08-139-010-0000 20-08-139-010-0000 20-08-139-010-0000 20-08-139-010-0000 20-08-139-010-0000 20-08-139-010-0000 20-08-139-010-00000 20-08-139-010-0000 20-08-139-010-0000 20-08-139-010-0000 20-08-139-010-0000 20-08-139-010-0000 20-08-139-010-0000 20-08-139-010-0000 | 615 E 63RD ST 5743 S PRAIRIE AVE 5800 S PRINCETON AVE 5831 S HALSTED ST 5839 S HALSTED ST 5529 S STEWART AVE 6125 S STEWART AVE 5756 S PERRY AVE 5814 S CALUMET AVE 5814 S CALUMET AVE 5824 S LOWE AVE 5822 S PRINCETON AVE 5834 S LOWE AVE 5822 S PRINCETON AVE 5834 I W 59TH PL 6139 S PRINCETON AVE 5845 S PRINCETON AVE 5851 S PRINCETON AVE 5852 S P | Owned by City Ow | | B3-3 RM-5 RS-3 C1-2 M1-2 RS-3 RS-3 RS-3 RS-3 RS-3 RS-3 RS-3 RS-3 | 20 WOODLAWN 20 WASHINGTON PARK 20 ENGLEWOOD 20 WOODLAWN 20 WOODLAWN 20 WOODLAWN 20 WOODLAWN 20 ENGLEWOOD 20 NEW CITY 2 | Unverified | | - |
| 20-22-204-004-0000 20-15-117-009-0000 20-16-100-026-0000 20-16-100-026-0000 20-16-120-008-0000 20-16-120-008-0000 20-16-120-008-0000 20-16-129-043-0000 20-16-129-043-0000 20-16-129-043-0000 20-16-129-043-0000 20-16-129-077-0000 20-16-129-077-0000 20-16-139-007-0000 20-16-139-007-0000 20-16-139-007-0000 20-16-139-007-0000 20-16-139-007-0000 20-16-139-0000 20-16-139-0000 20-16-139-0000 20-16-139-0000 20-16-139-0000 20-16-139-0000 20-16-139-0000 20-16-139-0000 20-16-139-0000 20-16-139-0000 20-11-008-0000 20-08-129-010-0000 20-08-129-010-0000 20-08-129-010-0000 20-08-129-010-0000 20-08-129-010-0000 20-08-129-010-0000 20-08-129-010-0000 20-08-129-010-0000 20-08-129-010-0000 20-08-129-010-0000 20-08-129-010-0000 20-08-129-010-0000 20-08-129-010-0000 20-08-129-010-0000 20-08-129-010-0000 20-08-129-010-0000 20-08-129-010-0000 20-08-129-010-0000 20-08-129-010-0000 20-08-129-010-0000 20-08-139-010-0000 20-08-139-010-0000 20-08-139-010-0000 20-08-139-010-0000 20-08-139-010-0000 20-08-139-010-0000 20-08-139-010-0000 20-08-139-010-0000 20-08-139-010-0000 20-08-139-010-0000 20-08-139-010-0000 20-08-139-010-0000 20-08-139-010-0000 20-08-139-010-0000 20-08-139-010-0000 20-08-139-010-0000 20-08-139-010-0000 20-08-139-010-0000 20-08-139-010-0000 20-08-139-010-0000 20-08-139-010-0000 20-08-139-010-0000 20-08-139-010-0000 20-08-139-010-0000 20-08-139-010-0000 20-08-139-010-0000 20-08-139-010-0000 20-08-139-010-0000 20-08-139-010-0000 20-08-139-010-0000 20-08-139-010-0000 20-08-139-010-0000 20-08-139-010-0000 20-08-139-010-0000 20-08-139-010-0000 20-08-139-010-0000 20-08-139-010-0000 20-08-139-010-0000 20-08-139-010-0000 20-08-139-010-0000 20-08-139-010-0000 20-08-139-010-0000 20-08-139-010-0000 20-08-139-010-0000 20-08-139-010-0000 20-08-139-010-0000 20-08-139-010-0000 20-08-139-010-0000 20-08-139-010-0000 20-08-139-010-0000 20-08-139-010-00000 20-08-139-010-0000 20-08-139-010-0000 20-08-139-010-0000 20-08-139-010-0000 20-08-139-010-0000 20-08-139-010-0000 20-08-139-010-0000 | 615 E 63RD ST 5743 S PRAIRIE AVE 5800 S PRINCETON AVE 5831 S HALSTED ST 5839 S HALSTED ST 5529 S STEWART AVE 6125 S STEWART AVE 6125 S STEWART AVE 5756 S PERRY AVE 5814 S CALUMET AVE 5814 S PRINCETON AVE 5815 S PRINCETON AVE 5815 S PRINCETON AVE 5816 S PRINCETON AVE 5810 S ASHLAND AVE 5810 S ASHLAND AVE 5810 S ASHLAND AVE 5810 S ASHLAND AVE 5811 S ASHLAND AVE 5812 S CARPENTER ST 5812 S CARPENTER ST 5813 S ASHLAND AVE 5813 S ASHLAND AVE 5813 S ASHLAND AVE 5813 S ASHLAND AVE 5814 S ASHLAND AVE 5815 S MARS ST 5824 S DR MARTIN LUTHER KING JR DR 5819 S WARBASH AVE 5820 W S SIST PL 5818 S HALSTED ST | Owned by City Ow | | B3-3 RM-5 RS-3 C1-2 M1-2 RS-3 RS-3 RS-3 RS-3 RS-3 RS-3 RS-3 RS-3 | 20 WOODLAWN 20 WASHINGTON PARK 20 ENGLEWOOD 20 NEW CITY | Unverified | | - |
| 20-22-204-004-0000 20-15-117-009-0000 20-16-117-009-0000 20-16-100-026-0000 20-16-100-026-0000 20-16-120-008-0000 20-16-120-008-0000 20-16-415-012-0000 20-16-415-012-0000 20-16-415-012-0000 20-16-413-0000 20-16-413-0000 20-16-413-007-0000 20-16-418-007-0000 20-16-418-007-0000 20-16-418-007-0000 20-16-418-007-0000 20-16-418-007-0000 20-16-418-007-0000 20-16-418-007-0000 20-16-418-007-0000 20-16-418-001-0000 20-16-418-001-0000 20-16-418-001-0000 20-16-418-001-0000 20-16-418-001-0000 20-16-418-001-0000 20-16-418-001-0000 20-16-418-001-0000 20-16-418-001-0000 20-16-418-001-0000 20-16-418-001-0000 20-16-418-001-0000 20-16-418-001-0000 20-16-418-001-0000 20-16-418-001-0000 20-16-418-011-0000 20-16-418-011-0000 20-16-418-011-0000 20-16-418-011-0000 20-16-418-011-0000 20-16-418-011-0000 20-16-418-011-0000 20-16-418-011-0000 20-16-418-011-0000 20-16-418-011-0000 20-16-418-011-0000 20-16-418-011-0000 20-16-418-011-0000 20-16-418-011-0000 20-16-418-011-0000 20-16-418-011-0000 20-16-418-011-0000 20-16-418-011-0000 20-16-418-011-0000 20-16-418-011-0000 20-16-418-011-0000 20-16-418-011-0000 20-16-418-011-0000 20-16-418-011-0000 20-16-418-011-0000 20-16-418-011-0000 20-16-418-011-0000 20-16-418-011-0000 20-16-418-011-0000 20-16-418-011-0000 20-16-418-011-0000 20-16-418-011-0000 20-16-418-011-0000 20-16-418-011-0000 20-16-418-011-0000 20-16-418-011-0000 20-16-418-011-0000 20-16-418-011-0000 20-16-418-0000 20-16-418-0000 20-16-418-0000 20-16-418-0000 20-16-418-0000 20-16-418-0000 20-16-418-0000 20-16-418-0000 20-16-418-0000 20-16-418-0000 20-16-418-0000 20-16-418-0000 20-16-418-0000 20-16-418-0000 20-16-418-0000 20-16-418-0000 20-16-418-0000 20-16-418-0000 20-16-418-0000 20-16-418-0000 20-16-418-0000 20-16-418-0000 20-16-418-0000 20-16-418-0000 20-16-418-0000 20-16-418-0000 20-16-418-0000 20-16-418-0000 20-16-418-0000 20-16-418-0000 20-16-418-0000 20-16-418-0000 20-16-418-0000 20-16-418-0000 20-16-418-0000 20-16-418-0000 20-16-418-0000 20-16-418-0000 20-16-418-00000 20-16-418-0000 20-16-418-0000 20-16-418-0000 20-16-418-0000 20 | 615 E 63RD ST 5743 S PRAIRIE AVE 5800 S PRINCETON AVE 5831 S HALSTED ST 5839 S HALSTED ST 5529 S STEWART AVE 6125 S STEWART AVE 5756 S PERRY AVE 5814 S CALUMET AVE 5814 S CALUMET AVE 5824 S LOWE AVE 5822 S PRINCETON AVE 5834 S LOWE AVE 5822 S PRINCETON AVE 5834 I W 59TH PL 6139 S PRINCETON AVE 5845 S PRINCETON AVE 5851 S PRINCETON AVE 5852 S P | Owned by City Ow | | B3-3 RM-5 RS-3 C1-2 M1-2 RS-3 RS-3 RS-3 RS-3 RS-3 RS-3 RS-3 RS-3 | 20 WOODLAWN 20 WASHINGTON PARK 20 ENGLEWOOD 20 WOODLAWN 20 WOODLAWN 20 WOODLAWN 20 WOODLAWN 20 ENGLEWOOD 20 NEW CITY 2 | Unverified | | - |
| 20-22-204-004-0000 20-15-117-009-0000 20-16-100-026-0000 20-16-100-026-0000 20-16-120-008-0000 20-16-120-008-0000 20-16-120-008-0000 20-16-129-004-0000 20-16-129-004-0000 20-15-123-013-0000 20-16-102-007-0000 20-16-102-007-0000 20-16-402-005-0000 20-16-418-007-0000 20-16-418-007-0000 20-16-418-007-0000 20-16-418-007-0000 20-16-418-007-0000 20-16-418-007-0000 20-16-407-020-0000 20-16-407-020-0000 20-16-407-019-0000 20-08-124-001-0000 20-08-124-001-0000 20-08-124-001-0000 20-08-125-041-0000 20-08-106-002-0000 20-08-106-002-0000 20-08-106-002-0000 20-08-412-001-0000 20-08-412-001-0000 20-08-412-001-0000 20-08-412-001-0000 20-08-412-001-0000 20-08-412-001-0000 20-08-412-001-0000 20-08-412-001-0000 20-08-412-001-0000 20-08-412-001-0000 20-08-412-001-0000 20-08-412-001-0000 20-08-412-001-0000 20-08-412-001-0000 20-08-412-001-0000 20-08-412-001-0000 20-08-412-001-0000 20-08-412-001-0000 20-08-412-001-0000 20-08-412-001-0000 20-08-412-001-0000 20-08-412-001-0000 20-08-412-001-0000 20-08-412-001-0000 20-08-412-001-0000 20-08-412-001-0000 20-08-412-001-0000 20-08-412-001-0000 20-08-412-001-0000 20-08-412-001-0000 20-08-412-001-0000 20-08-412-001-0000 20-08-412-001-0000 20-08-412-001-0000 20-08-412-001-0000 20-08-412-001-0000 20-08-412-001-0000 20-08-412-001-0000 20-08-412-001-0000 20-08-412-001-0000 20-08-412-001-0000 20-08-412-001-0000 20-08-412-001-0000 20-08-412-001-0000 20-08-412-001-0000 20-08-412-001-0000 20-08-412-001-0000 20-08-412-001-0000 20-08-412-001-0000 20-08-412-001-0000 20-08-412-001-0000 20-08-412-001-0000 20-08-412-001-0000 20-08-412-001-0000 20-08-412-001-0000 20-08-412-001-0000 20-08-412-001-0000 20-08-412-001-0000 20-08-412-001-0000 20-08-412-001-0000 20-08-412-001-0000 20-08-412-001-0000 20-08-412-001-0000 20-08-412-001-0000 20-08-412-001-0000 20-08-412-001-0000 20-08-412-001-0000 20-08-412-001-0000 20-08-412-001-0000 20-08-412-001-0000 20-08-412-001-0000 20-08-412-001-0000 20-08-412-001-0000 20-08-412-001-0000 20-08-412-001-0000 20-08-412-001-0000 20-08-412-001-0000 20-08-412-001-0000 20-08-412-000 | 615 E 63RD ST 5743 S PRAIRIE AVE 5800 S PRINCETON AVE 5831 S HALSTED ST 5839 S HALSTED ST 5529 S STEWART AVE 5756 S PERNY AVE 5814 S CALUMET ON 5814 S CALUMET ON 5815 S PRINCETON AVE 3814 W 59TH PL 6159 S PRINCETON AVE 384 W 69TH PL 6119 S LANGLEY AVE 625 E 63RD ST 330 W 59TH PL 5001 S ASHLAND AVE 5049 S ASHLAND AVE 5049 S ASHLAND AVE 5114 W 51ST ST 4951 S HALSTED ST 4951 S HALSTED ST 522 S LOOMIS BLVD 4757 S THROOP ST 1222 W 52ND ST 5221 S ABERDEEN ST 5202 S SANGAMON ST 5355 S MAY ST 5355 S MAY ST 5356 S MAY ST 5110 W 51ST ST 5150 S CARPENTER ST 5150 S CARPENTER ST 5150 S CARPENTER ST 5155 S CARPENTER ST 5005 S ADA ST 5353 S HALSTED ST 5824 S DM MARTIN LUTHER KING JR DR 21 E 56TH ST 5101 S MAY ST 5110 W 51ST ST 5155 S CARPENTER ST 5055 S CARPENTER ST 5355 S HALSTED ST 5353 S HALSTED ST 5353 S HALSTED ST 5353 S HALSTED ST 5353 S HALSTED ST 5354 S MARSTIN LUTHER KING JR DR 5118 S HALSTED ST 5824 S DR MARTIN LUTHER KING JR DR 5919 S WABASH AVE 920 W 51ST PL 5118 S HALSTED ST 538 W SABASH AVE | Owned by City Ow | | B3-3 RM-5 RS-3 C1-2 M1-2 RS-3 RS-3 RS-3 RS-3 RS-3 RS-3 RS-3 RS-3 | 20 WOODLAWN 20 WASHINGTON PARK 20 ENGLEWOOD 20 WASHINGTON PARK 20 ENGLEWOOD 20 WOODLAWN 20 WOODLAWN 20 ENGLEWOOD 20 NEW CITY 20 NEW | Unverified | | - |

| 20-08-130-003-0000 | 5007 S THROOP ST 5012 S ELIZABETH ST | Owned by City | - | RS-3 RS-3 | 20 NEW CITY 20 NEW CITY | Unverified Unverified | - |
|------------------------------------------|--------------------------------------------|--------------------------------|---|--------------|------------------------------------------|------------------------------------------|--------------|
| 20-08-130-023-0000 20-22-230-040-0000 | 712 E 67TH ST | Owned by City Owned by City | - | RT-4 | 20 WOODLAWN | Unverified | |
| 20-21-204-020-0000 | 6422 S HARVARD AVE | Owned by City | | RT-4 | 20 ENGLEWOOD | Unverified | |
| 20-22-205-003-0000 | 645 E 63RD ST | Owned by City | - | B3-3 | 20 WOODLAWN | Unverified | |
| 20-22-207-026-0000 | 6326 S COTTAGE GROVE AVE | Owned by City | - | B3-3 | 20 WOODLAWN | Unverified | |
| 20-22-209-030-0000 | 6438 S EBERHART AVE | Owned by City | - | RT-4 | 20 WOODLAWN | Unverified | |
| 20-15-312-008-0000 | 6141 S STATE ST | Owned by City | - | M1-2 | 20 WASHINGTON PARK | Unverified | |
| 20-16-302-014-0000 | 5938 S WALLACE ST | Owned by City | - | M1-2 | 20 ENGLEWOOD | Unverified | |
| 20-15-312-030-0000 | 6136 S STATE ST | Owned by City | - | M1-2 | 20 GREATER GRAND CROSSING | Unverified | - |
| 20-14-412-022-0000 | 1200 E 63RD ST | Owned by City | - | PD 723 | 20 WOODLAWN | Unverified | - |
| 20-14-317-006-0000 | 6225 S GREENWOOD AVE | Owned by City | - | RM-5 RS-3 | 20 WOODLAWN | Unverified | - |
| 20-16-313-016-0000 | 511 W 60TH PL | Owned by City | - | RT-4 | 20 ENGLEWOOD | Unverified | 6/18/1985 - |
| 20-21-121-022-0000 20-21-113-033-0000 | 6512 S STEWART AVE 6448 S EGGLESTON AVE | Owned by City Owned by City | - | RT-4 | 20 ENGLEWOOD 20 ENGLEWOOD | Verified Unverified | 0/16/1965 - |
| 20-21-113-033-0000 | 6411 S NORMAL BLVD | Owned by City | | RT-4 | 20 ENGLEWOOD 20 ENGLEWOOD | Unverified | |
| 20-21-113-004-0000 | 6351 S NORMAL BLVD | Owned by City | | RT-4 | 20 ENGLEWOOD 20 ENGLEWOOD | Unverified | |
| 20-21-104-017-0000 | 6334 S PARNELL AVE | Owned by City | _ | RT-4 | 20 ENGLEWOOD | Unverified | _ |
| 20-16-322-009-0000 | 523 W 62ND ST | Owned by City | _ | RS-3 | 20 ENGLEWOOD | Unverified | _ |
| 20-16-316-031-0000 | 502 W 61ST PL | Owned by City | | RS-3 | 20 ENGLEWOOD | Unverified | _ |
| 20-14-409-009-0000 | 6147 S KENWOOD AVE | Owned by City | - | RM-5 | 20 WOODLAWN | Partially Verified | 6/29/1971 - |
| 20-22-212-008-0000 | 6421 S ST LAWRENCE AVE | Owned by City | - | RT-4 | 20 WOODLAWN | Verified | 1/9/2006 - |
| 20-23-115-018-0000 | 6553 S INGLESIDE AVE | Owned by City | - | RT-4 | 20 WOODLAWN | Partially Verified | - |
| 20-23-218-012-0000 | 1437 E 65TH PL | Owned by City | - | RM-5 | 20 WOODLAWN | Partially Verified | |
| 20-23-106-014-0000 | 6411 S ELLIS AVE | Owned by City | - | RT-4 | 20 WOODLAWN | Partially Verified | |
| 20-16-309-009-0000 | 639 W 60TH ST | Owned by City | - | RS-3 | 20 ENGLEWOOD | Partially Verified | |
| 20-16-301-050-0000 | 5956 S LOWE AVE | Owned by City | - | RS-3 | 20 ENGLEWOOD | Partially Verified | - |
| 20-23-106-046-0000 | 6336 S GREENWOOD AVE | Owned by City | - | RT-4 | 20 WOODLAWN | Partially Verified | |
| 20-08-430-032-0000 20-15-417-001-0000 | 811 W 54TH PL | Owned by City | | B3-2 | 20 NEW CITY | Verified | 6/27/2005 - |
| | 6201 S VERNON AVE 6519 S NORMAL BLVD | Owned by City | - | RM-5 RT-4 | 20 WOODLAWN | Unverified | |
| 20-21-121-010-0000 20-21-111-007-0000 | 6404 S PARNELL AVE | Owned by City Owned by City | - | RT-4 | 20 ENGLEWOOD 20 ENGLEWOOD | Partially Verified Partially Verified | - |
| 20-21-111-007-0000 | 805 W 63RD ST | Owned by City | - | C1-2 | 20 ENGLEWOOD 20 ENGLEWOOD | Partially Verified | - |
| 20-16-314-033-0000 | 400 W 60TH ST | Owned by City | - | RS-3 | 20 ENGLEWOOD 20 ENGLEWOOD | Partially Verified | |
| 20-08-419-003-0000 | 5305 S MORGAN ST | Owned by City | _ | RS-3 | 20 NEW CITY | Verified Verified | 10/16/2000 - |
| 20-08-427-033-0000 | 918 W 54TH PL | Owned by City | _ | RS-3 | 20 NEW CITY | Verified | 9/10/2004 - |
| 20-09-317-024-0000 | 5300 S UNION AVE | Owned by City | | RS-3 | 20 NEW CITY | Verified | 1/24/2005 - |
| 20-16-220-027-0000 | 5740 S LAFAYETTE AVE | Owned by City | - | RS-3 | 20 WASHINGTON PARK | Verified | 8/14/1998 - |
| 20-16-212-019-0000 | 5726 S LA SALLE ST | Owned by City | - | RS-3 | 20 ENGLEWOOD | Verified | 6/21/1977 - |
| 20-08-409-029-0000 | 5214 S ABERDEEN ST | Owned by City | - | RS-3 | 20 NEW CITY | Verified | 1/7/1998 - |
| 20-23-218-002-0000 | 1400 E 65TH PL | Owned by City | - | RM-5 | 20 WOODLAWN | Unverified | |
| 20-23-212-025-0000 | 6449 S KIMBARK AVE | Owned by City | - | RS-2 | 20 WOODLAWN | Unverified | |
| 20-23-106-001-0000 | 1017 E 63RD ST | Owned by City | - | PD 723 | 20 WOODLAWN | Unverified | - |
| 20-08-305-009-0000 | 1301 W 51ST ST | Owned by City | - | B3-2 | 20 NEW CITY | Verified | 2/18/2004 - |
| 20-15-113-035-0000 | 5748 S WABASH AVE | Owned by City | - | RT-4 | 20 WASHINGTON PARK | Unverified | |
| 20-15-117-001-0000 | 5701 S PRAIRIE AVE | Owned by City | - | RM-5 | 20 WASHINGTON PARK | Unverified | - |
| 20-15-117-010-0000 | 5747 S PRAIRIE AVE | Owned by City | - | B3-3 | 20 WASHINGTON PARK | Unverified | - |
| 20-16-215-022-0000 | 5728 S STATE ST | Owned by City | - | C1-2 | 20 WASHINGTON PARK | Unverified | - |
| 20-16-100-027-0000 | 5633 S HALSTED ST | Owned by City | - | C1-2 | 20 ENGLEWOOD | Unverified | - |
| 20-16-101-018-0000 20-16-200-005-0000 | 5549 S EMERALD AVE 5523 S STEWART AVE | Owned by City Owned by City | - | RS-3 RS-3 | 20 ENGLEWOOD 20 ENGLEWOOD | Unverified Unverified | - |
| 20-15-118-006-0000 | 5719 S CALUMET AVE | Owned by City | - | RM-5 | 20 WASHINGTON PARK | Unverified | |
| 20-15-313-058-0000 | 6670 S MICHIGAN AVE | Owned by City | | RS-3 | 20 GREATER GRAND CROSSING | Unverified | |
| 20-15-123-007-0000 | 5831 S PRAIRIE AVE | Owned by City | _ | RM-5 | 20 WASHINGTON PARK | Unverified | _ |
| 20-15-405-007-0000 | 6000 S CHAMPLAIN AVE | Owned by City | | RM-5 | 20 WOODLAWN | Unverified | _ |
| 20-16-221-050-0000 | 5754 S STATE ST | Owned by City | - | C1-2 | 20 WASHINGTON PARK | Unverified | _ |
| 20-16-112-010-0000 | 5735 S HALSTED ST | Owned by City | - | C1-2 | 20 ENGLEWOOD | Unverified | |
| 20-15-421-032-0000 | 658 E 63RD ST | Owned by City | - | B3-3 | 20 WOODLAWN | Unverified | |
| 20-16-100-009-0000 | 5527 S HALSTED ST | Owned by City | - | B3-2 | 20 ENGLEWOOD | Unverified | - |
| 20-08-124-041-0000 | 5038 S JUSTINE ST | Owned by City | - | RT-4 | 20 NEW CITY | Unverified | |
| 20-08-124-044-0000 | 5046 S JUSTINE ST | Owned by City | - | RT-4 | 20 NEW CITY | Unverified | |
| 20-08-125-038-0000 | 1522 W 51ST ST | Owned by City | - | B3-2 | 20 NEW CITY | Unverified | - |
| 20-15-109-053-0000 | 5650 S INDIANA AVE | Owned by City | - | RM-5 | 20 WASHINGTON PARK | Unverified | - |
| 20-08-102-048-0000 | 4758 S BISHOP ST | Owned by City | | RT-4 | 20 NEW CITY | Unverified Unverified | |
| 20-08-307-001-0000 20-08-309-038-0000 | 1221 W 51ST ST 5244 S LAFLIN ST | Owned by City | - | B3-2 RS-3 | 20 NEW CITY 20 NEW CITY | Unverified | - |
| 20-08-409-022-0000 | 5257 S MAY ST | Owned by City Owned by City | | RS-3 | 20 NEW CITY | Unverified | |
| 20-15-309-032-0000 | 236 E 61ST ST | Owned by City | - | B3-2 | 20 WASHINGTON PARK | Unverified | |
| 20-09-301-005-0000 | 5117 S EMERALD AVE | Owned by City | | RS-3 | 20 NEW CITY | Unverified | |
| 20-09-301-024-0000 | 5110 S UNION AVE | Owned by City | | RS-3 | 20 NEW CITY | Unverified | _ |
| 20-08-313-042-0000 | 5346 S LAFLIN ST | Owned by City | - | RS-3 | 20 NEW CITY | Unverified | - |
| 20-08-317-035-0000 | 5440 S LAFLIN ST | Owned by City | - | RS-3 | 20 NEW CITY | Unverified | - |
| 20-08-426-006-0000 | 5415 S CARPENTER ST | Owned by City | - | RS-3 | 20 NEW CITY | Unverified | - |
| 20-08-401-034-0000 | 5128 S ABERDEEN ST | Owned by City | - | RS-3 | 20 NEW CITY | Unverified | - |
| 20-08-215-039-0000 | 5040 S ABERDEEN ST | Owned by City | - | RS-3 | 20 NEW CITY | Unverified | - |
| 20-08-129-008-0000 | 5015 S ADA ST | Owned by City | - | RS-3 | 20 NEW CITY | Unverified | - |
| 20-08-129-023-0000 | 5010 S THROOP ST | Owned by City | - | RS-3 | 20 NEW CITY | Unverified | = = |
| 20-15-124-029-0000 | 5842 S DR MARTIN LUTHER KING JR DR | Owned by City | - | RM-5 | 20 WASHINGTON PARK | Unverified | - |
| 20-15-102-016-0000 | 5520 S INDIANA AVE 227 E 55TH PL | Owned by City | - | RM-5 RM-5 | 20 WASHINGTON PARK 20 WASHINGTON PARK | Unverified | - |
| 20-15-105-012-0000 | | Owned by City | - | | | Unverified Unverified | - |
| 20-08-129-029-0000 20-08-129-037-0000 | 5026 S THROOP ST 1324 W 51ST ST | Owned by City Owned by City | | RS-3 B3-2 | 20 NEW CITY 20 NEW CITY | Unverified | |
| 20-08-303-036-0000 | 5134 S LOOMIS BLVD | Owned by City | - | RT-4 | 20 NEW CITY | Unverified | - |
| 20-08-130-002-0000 | 5005 S THROOP ST | Owned by City | _ | RS-3 | 20 NEW CITY | Unverified | - |
| 20-08-130-006-0000 | 5015 S THROOP ST | Owned by City | - | RS-3 | 20 NEW CITY | Unverified | - |
| 20-15-304-012-0000 | 5949 S PRAIRIE AVE | Owned by City | - | RM-5 | 20 WASHINGTON PARK | Unverified | - |
| 20-15-304-030-0000 | 5925 S CALUMET AVE | Owned by City | - | RM-5 | 20 WASHINGTON PARK | Unverified | = = |
| 20-09-300-012-0000 | 5131 S HALSTED ST | Owned by City | - | C1-2 | 20 NEW CITY | Unverified | - |
| 20-09-300-014-0000 | 5137 S HALSTED ST | Owned by City | - | C1-2 | 20 NEW CITY | Unverified | - |
| 20-22-406-014-0000 | 6743 S EVANS AVE | Owned by City | - | RS-3 | 20 WOODLAWN | Unverified | - |
| 20-22-213-007-0000 | 6421 S CHAMPLAIN AVE | Owned by City | - | RT-4 | 20 WOODLAWN | Unverified | - |
| 20-22-222-050-0000 | 6530 S EVANS AVE | Owned by City | - | RT-4 | 20 WOODLAWN | Unverified | - |
| 20-16-212-003-0000 | 5711 S WENTWORTH AVE | Owned by City | - | C1-1 | 20 ENGLEWOOD | Partially Verified | = = |
| 20-14-317-007-0000 | 6233 S GREENWOOD AVE | Owned by City | - | RM-5 | 20 WOODLAWN | Unverified | = = |
| 20-15-311-011-0000 | 344 E 61ST ST | Owned by City | - | B2-1 | 20 WASHINGTON PARK | Partially Verified | - |
| 20-16-313-010-0000 | 535 W 60TH PL | Owned by City | - | RS-3 | 20 ENGLEWOOD | Unverified | - |
| 20-16-314-011-0000 20-16-309-020-0000 | 423 W 60TH PL 601 W 60TH ST | Owned by City Owned by City | - | RS-3 RS-3 | 20 ENGLEWOOD 20 ENGLEWOOD | Unverified Partially Verified | - |
| 20-16-302-006-0000 | 5937 S LOWE AVE | Owned by City | _ | M1-2 | 20 ENGLEWOOD 20 ENGLEWOOD | Unverified | - |
| | | o o y city | | | | | |
| 20-22-202-022-0000 | 6316 S RHODES AVE | Owned by City | - | RT-4 | 20 WOODLAWN | Unverified | - |
| 20-22-202-022-0000 20-21-120-012-0000 | 6316 S RHODES AVE 530 W 65TH PL | Owned by City Owned by City | - | RT-4 | 20 WOODLAWN 20 ENGLEWOOD | Unverified Verified | 10/4/1976 - |

| 20-21-121-011-0000 | 6521 S NORMAL BLVD | Owned by City | - | RT-4 | 20 ENGLEWOOD | Unverified | - |
|--------------------------------------------------------------------------------------------------------------------------------------------------------|------------------------------------------------------------------------------------------------------------------------|----------------------------------------------------------------------------------------------------|---|--------------------------------------|------------------------------------------------------------------------------|------------------------------------------------------|---------------------------------------|
| 20-21-112-038-0000 | 512 W 65TH ST | Owned by City | - | RT-4 | 20 ENGLEWOOD | Unverified | |
| 20-21-114-009-0000 | 6425 S EGGLESTON AVE | Owned by City | - | RT-4 | 20 ENGLEWOOD | Unverified | |
| 20-21-105-009-0000 | 6331 S PARNELL AVE | Owned by City | - | RT-4 | 20 ENGLEWOOD 20 ENGLEWOOD | Unverified Unverified | - |
| 20-16-319-020-0000 | 546 W 62ND ST | Owned by City | - | RS-3 RS-3 | | | - |
| 20-16-320-025-0000 20-07-229-039-0000 | 6144 S STEWART AVE 5034 S MARSHFIELD AVE | Owned by City Owned by City | - | RS-3 | 20 ENGLEWOOD 20 NEW CITY | Unverified Unverified | - |
| 20-15-408-022-0000 | 6142 S VERNON AVE | Owned by City | - | RM-5 | 20 WOODLAWN | Verified | 7/30/1996 - |
| 20-15-105-011-0000 | 225 E 55TH PL | Owned by City | | RM-5 | 20 WASHINGTON PARK | Verified | 3/22/1991 - |
| 20-16-405-055-0000 | 37 W 59TH ST | Owned by City | _ | C1-2 | 20 WASHINGTON PARK | Verified | 12/21/2006 - |
| 20-09-316-002-0000 | 5305 S HALSTED ST | Owned by City | _ | C1-2 | 20 NEW CITY | Verified | 1/16/2002 - |
| 20-23-105-066-0000 | 6452 S INGLESIDE AVE | Owned by City | - | RT-4 | 20 WOODLAWN | Partially Verified | |
| 20-23-109-036-0000 | 6458 S UNIVERSITY AVE | Owned by City | - | RT-4 | 20 WOODLAWN | Partially Verified | _ |
| 20-23-101-008-0000 | 6311 S MARYLAND AVE | Owned by City | - | B3-3 | 20 WOODLAWN | Partially Verified | - |
| 20-23-101-031-0000 | 6340 S DREXEL AVE | Owned by City | - | RM-5 | 20 WOODLAWN | Partially Verified | - |
| 20-16-309-019-0000 | 605 W 60TH ST | Owned by City | - | RS-3 | 20 ENGLEWOOD | Partially Verified | - |
| 20-23-105-008-0000 | 6342 S INGLESIDE AVE | Owned by City | - | RT-4 | 20 WOODLAWN | Partially Verified | |
| 20-23-204-003-0000 | 6402 S BLACKSTONE AVE | Owned by City | - | PD 894 | 20 WOODLAWN | Verified | 10/22/1979 - |
| 20-14-316-028-0000 | 1022 E 63RD ST | Owned by City | - | PD 723 | 20 WOODLAWN | Partially Verified | - |
| 20-14-316-031-0000 | 6208 S GREENWOOD AVE | Owned by City | - | RM-5 | 20 WOODLAWN | Partially Verified | - |
| 20-21-114-030-0000 | 6440 S STEWART AVE | Owned by City | - | RT-4 | 20 ENGLEWOOD | Partially Verified | - |
| 20-21-113-007-0000 | 6419 S NORMAL BLVD | Owned by City | - | RT-4 | 20 ENGLEWOOD | Partially Verified | |
| 20-21-113-006-0000 | 6417 S NORMAL BLVD | Owned by City | - | RT-4 | 20 ENGLEWOOD | Partially Verified | - |
| 20-21-111-006-0000 | 6402 S PARNELL AVE | Owned by City | - | RT-4 | 20 ENGLEWOOD | Partially Verified | |
| 20-08-116-014-0000 | 4941 S ASHLAND AVE | Owned by City | - | B3-2 | 20 NEW CITY | Verified | 2/18/2004 - |
| 20-16-313-028-0000 | 526 W 61ST ST | Owned by City | - | RS-3 | 20 ENGLEWOOD | Partially Verified | 7/24/4070 |
| 20-14-308-036-0000 20-23-211-046-0000 | 6156 S INGLESIDE AVE 6550 S KIMBARK AVE | Owned by City | - | RM-5 RS-2 | 20 WOODLAWN 20 WOODLAWN | Verified Verified | 7/31/1978 - |
| | | Owned by City | - | RS-3 | | Verified | 4/13/2001 - 7/31/1992 - |
| 20-09-309-045-0000 20-22-227-020-0000 | 5252 S UNION AVE 532 E 67TH ST | Owned by City Owned by City | - | RT-4 | 20 NEW CITY 20 WOODLAWN | Verified | 9/19/2000 - |
| 20-23-105-027-0000 | 6431 S INGLESIDE AVE | Owned by City | - | RT-4 | 20 WOODLAWN | Unverified | 5/15/2000 - |
| 20-23-105-019-0000 | 6411 S INGLESIDE AVE | Owned by City | | RT-4 | 20 WOODLAWN | Unverified | |
| 20-23-104-055-0000 | 6408 S INGLESIDE AVE | Owned by City | _ | RT-4 | 20 WOODLAWN | Unverified | |
| 20-23-106-021-0000 | 6401 S ELLIS AVE | Owned by City | _ | RT-4 | 20 WOODLAWN | Unverified | _ |
| 20-23-109-026-0000 | 1115 E 64TH ST | Owned by City | _ | RT-4 | 20 WOODLAWN | Unverified | _ |
| 20-23-108-016-0000 | 6327 S WOODLAWN AVE | Owned by City | _ | B3-3 | 20 WOODLAWN | Unverified | _ |
| 20-23-108-008-0000 | 6320 S WOODLAWN AVE | Owned by City | - | PD 723 | 20 WOODLAWN | Unverified | _ |
| 20-08-204-037-0000 | 4844 S MAY ST | Owned by City | - | M2-2 | 20 NEW CITY | Verified | 2/19/2004 - |
| 20-16-411-026-0000 | 6022 S LA SALLE ST | Owned by City | - | RS-3 | 20 ENGLEWOOD | Unverified | - |
| 20-16-415-003-0000 | 6105 S STEWART AVE | Owned by City | - | RS-3 | 20 ENGLEWOOD | Unverified | - |
| 20-15-116-021-0000 | 5736 S PRAIRIE AVE | Owned by City | - | RM-5 | 20 WASHINGTON PARK | Unverified | - |
| 20-15-116-023-0000 | 5744 S PRAIRIE AVE | Owned by City | - | B3-3 | 20 WASHINGTON PARK | Unverified | - |
| 20-16-100-024-0000 | 5625 S HALSTED ST | Owned by City | - | C1-2 | 20 ENGLEWOOD | Unverified | |
| 20-16-101-037-0000 | 5651 S EMERALD AVE | Owned by City | - | RS-3 | 20 ENGLEWOOD | Unverified | |
| 20-16-121-017-0000 | 5800 S UNION AVE | Owned by City | - | RS-3 | 20 ENGLEWOOD | Unverified | - |
| 20-16-415-043-0000 | 334 W 61ST PL | Owned by City | - | RS-3 | 20 ENGLEWOOD | Unverified | - |
| 20-15-120-003-0000 | 5815 S WABASH AVE | Owned by City | - | RT-4 | 20 WASHINGTON PARK | Unverified | - |
| 20-15-122-022-0000 | 5804 S PRAIRIE AVE | Owned by City | - | B3-3 | 20 WASHINGTON PARK | Unverified | - |
| 20-15-122-024-0000 | 5810 S PRAIRIE AVE | Owned by City | - | RM-5 | 20 WASHINGTON PARK | Unverified | - |
| 20-15-314-075-0000 | 6141 S INDIANA AVE | Owned by City | - | RM-5 | 20 WASHINGTON PARK | Unverified | - |
| 20-15-316-017-0000 | 6231 S PRAIRIE AVE | Owned by City | - | RM-5 | 20 WASHINGTON PARK | Unverified | |
| 20-15-123-001-0000 | 301 E 58TH ST | Owned by City | - | B3-3 | 20 WASHINGTON PARK | Unverified | |
| 20-16-220-050-0000 | 5838 S LAFAYETTE AVE | Owned by City | - | RS-3 | 20 WASHINGTON PARK | Unverified | - |
| 20-15-402-013-0000 | 434 E 61ST ST | Owned by City | - | B2-1 | 20 WOODLAWN | Unverified | - |
| 20-16-221-047-0000 | 5825 S LAFAYETTE AVE | Owned by City | - | RS-3 | 20 WASHINGTON PARK | Unverified | |
| 20-15-405-029-0000 | 618 E 61ST ST | Owned by City | - | B2-1 | 20 WOODLAWN | Unverified | |
| 20-16-409-010-0000 | 333 W 60TH PL | Owned by City | - | RS-3 | 20 ENGLEWOOD | Unverified | |
| 20-16-100-019-0000 | 5605 S HALSTED ST | Owned by City | - | C2-2 RS-3 | 20 ENGLEWOOD | Unverified Unverified | - |
| 20-16-113-015-0000 20-08-125-040-0000 | 5737 S EMERALD AVE 1518 W 51ST ST | Owned by City | - | R3-3 B3-2 | 20 ENGLEWOOD 20 NEW CITY | Unverified | - |
| 20-08-123-040-0000 | 950 W GARFIELD BLVD | Owned by City Owned by City | - | RS-3 | 20 NEW CITY | Unverified | |
| 20-08-106-043-0000 | 4759 S THROOP ST | Owned by City | | RS-3 | 20 NEW CITY | Unverified | |
| 20-08-309-022-0000 | 5200 S LAFLIN ST | Owned by City | _ | RS-3 | 20 NEW CITY | Unverified | _ |
| 20-08-414-044-0000 | 5229 S GREEN ST | Owned by City | _ | RS-3 | 20 NEW CITY | Unverified | _ |
| 20-08-415-024-0000 | 5302 S MAY ST | Owned by City | | RS-3 | 20 NEW CITY | Unverified | _ |
| 20-08-131-045-0000 | 1200 W 51ST ST | Owned by City | - | B3-2 | 20 NEW CITY | Unverified | _ |
| 20-15-310-028-0000 | 6046 S CALUMET AVE | Owned by City | - | B2-1 | 20 WASHINGTON PARK | Unverified | - |
| 20-09-301-038-0000 | 5146 S UNION AVE | Owned by City | - | RS-3 | 20 NEW CITY | Unverified | - |
| 20-08-113-044-0000 | 4844 S THROOP ST | Owned by City | - | RS-3 | 20 NEW CITY | Unverified | |
| 20-08-319-009-0000 | 5421 S BISHOP ST | Owned by City | - | RS-3 | 20 NEW CITY | Unverified | - |
| 20-08-422-017-0000 | 829 W 53RD PL | Owned by City | - | RS-3 | 20 NEW CITY | Unverified | - |
| 20-15-106-015-0000 | 346 E 56TH ST | Owned by City | - | RM-5 | 20 WASHINGTON PARK | Unverified | - |
| 20-15-107-049-0000 | 5656 S WABASH AVE | Owned by City | - | RT-4 | 20 WASHINGTON PARK | Unverified | - |
| 20-08-401-028-0000 | 5108 S ABERDEEN ST | Owned by City | - | B3-2 | 20 NEW CITY | Unverified | - |
| 20-08-216-015-0000 | 5039 S ABERDEEN ST | Owned by City | - | RS-3 | 20 NEW CITY | Unverified | - |
| 20-08-116-026-0000 | 4916 S JUSTINE ST | Owned by City | - | RT-4 | 20 NEW CITY | Unverified | - |
| 20-09-316-017-0000 | 5343 S HALSTED ST | Owned by City | - | C1-2 | 20 NEW CITY | Unverified | - |
| 20-09-316-019-0000 | 5347 S HALSTED ST | Owned by City | - | C1-2 | 20 NEW CITY | Unverified | |
| 20-08-407-039-0000 | 5144 S HALSTED ST | Owned by City | - | B3-2 | 20 NEW CITY | Unverified | - |
| 20-08-129-026-0000 20-08-129-036-0000 | 5016 S THROOP ST 5044 S THROOP ST | Owned by City | - | RS-3 RS-3 | 20 NEW CITY 20 NEW CITY | Unverified Unverified | |
| 20-08-129-036-0000 | 5017 S THROOP ST | Owned by City Owned by City | _ | RS-3 | 20 NEW CITY 20 NEW CITY | Unverified | - |
| 20-08-130-024-0000 | 5014 S ELIZABETH ST | Owned by City | | RS-3 | 20 NEW CITY | Unverified | |
| 20-08-130-024-0000 | 1236 W 51ST ST | Owned by City | _ | B3-2 | 20 NEW CITY | Unverified | - |
| 20-15-305-004-0000 | 5905 S CALUMET AVE | Owned by City | _ | RM-5 | 20 WASHINGTON PARK | Unverified | - |
| 20-09-300-025-0000 | 5110 S EMERALD AVE | Owned by City | - | RS-3 | 20 NEW CITY | Unverified | - |
| 20-09-300-031-0000 | 5124 S EMERALD AVE | Owned by City | - | RS-3 | 20 NEW CITY | Unverified | - |
| 20-22-230-027-0000 | 6632 S EVANS AVE | Owned by City | - | RT-4 | 20 WOODLAWN | Unverified | - |
| 20-22-401-030-0000 | 6728 S RHODES AVE | Owned by City | - | RS-3 | 20 WOODLAWN | Verified | 7/5/2006 - |
| 20-22-215-024-0000 | 6434 S COTTAGE GROVE AVE | Owned by City | - | B3-3 | 20 WOODLAWN | Unverified | - |
| 20-22-229-042-0000 | 652 E 67TH ST | Owned by City | - | B3-2 | 20 WOODLAWN | Unverified | - |
| 20-15-317-031-0000 | 363 E 61ST ST | Owned by City | - | B1-2 | 20 WASHINGTON PARK | Unverified | - |
| 20 13 317 031 0000 | | Owned by City | - | RT-3.5 | 20 WASHINGTON PARK | Unverified | - |
| 20-15-317-002-0000 | 6119 S CALUMET AVE | | | RS-3 | 20 ENGLEWOOD | Unverified | |
| 20-15-317-002-0000 20-16-300-048-0000 | 716 W 60TH ST | Owned by City | | | | | |
| 20-15-317-002-0000 20-16-300-048-0000 20-21-116-035-0000 | 716 W 60TH ST 6544 S UNION AVE | Owned by City Owned by City | - | RT-4 | 20 ENGLEWOOD | Unverified | - |
| 20-15-317-002-0000 20-16-300-048-0000 20-21-116-035-0000 20-21-116-020-0000 | 716 W 60TH ST 6544 S UNION AVE 6547 S EMERALD AVE | Owned by City Owned by City Owned by City | - | RT-4 RT-4 | 20 ENGLEWOOD 20 ENGLEWOOD | Unverified | - - |
| 20-15-317-002-0000 20-16-300-048-0000 20-21-116-035-0000 20-21-116-020-0000 20-21-119-005-0000 | 716 W 60TH ST 6544 S UNION AVE 6547 S EMERALD AVE 519 W 65TH ST | Owned by City Owned by City Owned by City Owned by City | - | RT-4 RT-4 RT-4 | 20 ENGLEWOOD 20 ENGLEWOOD 20 ENGLEWOOD | Unverified Unverified | |
| 20-15-317-002-0000 20-16-300-048-0000 20-21-116-035-0000 20-21-116-020-0000 20-21-119-005-0000 20-21-113-018-0000 | 716 W 60TH ST 6544 S UNION AVE 6547 S EMERALD AVE 519 W 65TH ST 6453 S NORMAL BLVD | Owned by City Owned by City Owned by City Owned by City Owned by City | - | RT-4 RT-4 RT-4 RT-4 | 20 ENGLEWOOD 20 ENGLEWOOD 20 ENGLEWOOD 20 ENGLEWOOD | Unverified Unverified Unverified | |
| 20-15-317-002-0000 20-16-300-048-0000 20-21-116-035-0000 20-21-116-020-0000 20-21-119-005-0000 20-21-113-018-0000 20-21-113-028-0000 | 716 W 60TH ST 6544 S UNION AVE 6547 S EMERALD AVE 519 W 65TH ST 6453 S NORMAL BLVD 6430 S EGGLESTON AVE | Owned by City Owned by City Owned by City Owned by City Owned by City Owned by City | - | RT-4 RT-4 RT-4 RT-4 RT-4 | 20 ENGLEWOOD 20 ENGLEWOOD 20 ENGLEWOOD 20 ENGLEWOOD 20 ENGLEWOOD | Unverified Unverified Unverified Unverified | · · · · · · · · · · · · · · · · · · · |
| 20-15-317-002-0000 20-16-300-048-0000 20-21-116-035-0000 20-21-116-020-0000 20-21-119-005-0000 20-21-113-018-0000 | 716 W 60TH ST 6544 S UNION AVE 6547 S EMERALD AVE 519 W 65TH ST 6453 S NORMAL BLVD | Owned by City Owned by City Owned by City Owned by City Owned by City | - | RT-4 RT-4 RT-4 RT-4 | 20 ENGLEWOOD 20 ENGLEWOOD 20 ENGLEWOOD 20 ENGLEWOOD | Unverified Unverified Unverified | |

| 20-21-106-024-0000 | 6338 S EGGLESTON AVE | Owned by City | - | RT-4 | 20 ENGLEWOOD | Unverified | |
|------------------------------------------|--------------------------------------------|--------------------------------|---|------------------|------------------------------------------|----------------------------------|------------------------------|
| 20-21-104-016-0000 | 6311 S PARNELL AVE | Owned by City | - | PD 280 | 20 ENGLEWOOD | Unverified | |
| 20-21-105-030-0000 | 6328 S NORMAL BLVD | Owned by City | - | RT-4 | 20 ENGLEWOOD | Unverified | |
| 20-16-325-003-0000 20-09-112-027-0000 | 547 W ENGLEWOOD AVE 707 W 50TH ST | Owned by City Owned by City | Y | RS-3 RS-3 | 20 ENGLEWOOD 20 NEW CITY | Unverified Partially Verified | |
| 20-22-203-009-0000 | 555 E 63RD ST | Owned by City | | B3-3 | 20 WOODLAWN | Verified | 10/9/2001 - |
| 20-08-430-029-0000 | 808 W GARFIELD BLVD | Owned by City | - | B3-2 | 20 NEW CITY | Verified | 10/9/1998 - |
| 20-23-211-043-0000 | 6554 S KIMBARK AVE | Owned by City | - | RS-2 | 20 WOODLAWN | | - |
| 20-23-220-008-0000 | 1427 E 65TH PL | Owned by City | - | RM-5 | 20 WOODLAWN | Partially Verified | |
| 20-23-213-032-0000 | 6414 S DORCHESTER AVE | Owned by City | - | RS-2 | 20 WOODLAWN | Partially Verified | |
| 20-14-317-022-0000 | 6228 S UNIVERSITY AVE | Owned by City | - | RM-5 | 20 WOODLAWN | Partially Verified | |
| 20-14-416-001-0000 | 1417 E 62ND PL | Owned by City | - | B3-3 | 20 WOODLAWN | Partially Verified | |
| 20-08-214-021-0000 | 1150 W 51ST ST | Owned by City | - | B3-2 | 20 NEW CITY | Verified | 2/19/2004 - |
| 20-23-105-059-0000 20-20-223-030-0000 | 6436 S ELLIS AVE 6542 S HALSTED ST | Owned by City Owned by City | - | RT-4 B3-2 | 20 WOODLAWN 20 ENGLEWOOD | Verified Partially Verified | 4/7/1995 - |
| 20-21-122-009-0000 | 412 W 66TH ST | Owned by City | _ | RT-4 | 20 ENGLEWOOD | Partially Verified | _ |
| 20-21-120-014-0000 | 534 W 65TH PL | Owned by City | - | RT-4 | 20 ENGLEWOOD | Partially Verified | _ |
| 20-21-122-008-0000 | 433 W 65TH PL | Owned by City | - | RT-4 | 20 ENGLEWOOD | Partially Verified | _ |
| 20-21-112-001-0000 | 6403 S PARNELL AVE | Owned by City | - | RT-4 | 20 ENGLEWOOD | Partially Verified | |
| 20-16-317-033-0000 | 6120 S STEWART AVE | Owned by City | - | RS-3 | 20 ENGLEWOOD | Partially Verified | |
| 20-08-404-046-0000 | 904 W 51ST PL | Owned by City | - | RS-3 | 20 NEW CITY | Verified | 3/5/1998 - |
| 20-14-408-012-0000 | 6157 S KIMBARK AVE | Owned by City | - | RM-5 | 20 WOODLAWN | Partially Verified | |
| 20-14-408-011-0000 | 6153 S KIMBARK AVE | Owned by City | - | RM-5 | 20 WOODLAWN | Partially Verified | 10/15/1006 |
| 20-08-409-030-0000 20-23-220-001-0000 | 5216 S ABERDEEN ST 1401 E 65TH PL | Owned by City Owned by City | - | RS-3 RM-5 | 20 NEW CITY 20 WOODLAWN | Verified Verified | 10/15/1996 - 10/25/1996 - |
| 20-15-124-016-0000 | 5800 S DR MARTIN LUTHER KING JR DR | Owned by City | - | RM-5 | 20 WASHINGTON PARK | Verified | 1/12/1995 - |
| 20-16-210-038-0000 | 5756 S WELLS ST | Owned by City | _ | RS-3 | 20 ENGLEWOOD | Verified | 9/5/1979 - |
| 20-22-204-020-0000 | 6351 S ST LAWRENCE AVE | Owned by City | - | RT-4 | 20 WOODLAWN | Unverified | |
| 20-22-406-003-0000 | 6707 S EVANS AVE | Owned by City | - | RS-3 | 20 WOODLAWN | Unverified | _ |
| 20-23-213-002-0000 | 6407 S KENWOOD AVE | Owned by City | - | PD 456 | 20 WOODLAWN | Unverified | |
| 20-23-106-015-0000 | 6347 S ELLIS AVE | Owned by City | - | RT-4 | 20 WOODLAWN | Unverified | |
| 20-23-101-029-0000 | 6336 S DREXEL AVE | Owned by City | - | RM-5 | 20 WOODLAWN | Unverified | |
| 20-23-105-007-0000 | 6331 S INGLESIDE AVE | Owned by City | - | RT-4 | 20 WOODLAWN | Unverified | |
| 20-23-113-031-0000 | 6542 S DREXEL AVE | Owned by City | - | RT-4 | 20 WOODLAWN | Unverified | |
| 20-14-316-029-0000 | 1028 E 63RD ST | Owned by City | - | PD 723 | 20 WOODLAWN | Unverified | |
| 20-14-317-032-0000 20-14-317-026-0000 | 1106 E 63RD ST 1126 E 63RD ST | Owned by City | - | PD 723 PD 723 | 20 WOODLAWN 20 WOODLAWN | Unverified | |
| 20-14-317-020-0000 | 6241 S GREENWOOD AVE | Owned by City Owned by City | - | RM-5 | 20 WOODLAWN | Unverified Unverified | |
| 20-22-204-001-0000 | 601 E 63RD ST | Owned by City | _ | B3-3 | 20 WOODLAWN | Unverified | _ |
| 20-15-420-030-0000 | 616 E 63RD ST | Owned by City | - | B3-3 | 20 WOODLAWN | Unverified | _ |
| 20-16-412-010-0000 | 6029 S LA SALLE ST | Owned by City | - | RS-3 | 20 ENGLEWOOD | Unverified | _ |
| 20-16-415-005-0000 | 6109 S STEWART AVE | Owned by City | - | RS-3 | 20 ENGLEWOOD | Unverified | |
| 20-15-116-002-0000 | 5709 S INDIANA AVE | Owned by City | - | RM-5 | 20 WASHINGTON PARK | Unverified | |
| 20-16-212-021-0000 | 5728 S LA SALLE ST | Owned by City | - | RS-3 | 20 ENGLEWOOD | Unverified | |
| 20-16-100-025-0000 | 5627 S HALSTED ST | Owned by City | - | C1-2 | 20 ENGLEWOOD | Unverified | |
| 20-16-100-070-0000 | 5652 S EMERALD AVE | Owned by City | - | RS-3 | 20 ENGLEWOOD | Unverified | |
| 20-16-101-063-0000 | 5630 S UNION AVE | Owned by City | - | RS-3 | 20 ENGLEWOOD | Unverified | |
| 20-16-121-038-0000 | 712 W 59TH ST | Owned by City | - | RS-3 M1-2 | 20 ENGLEWOOD | Unverified | |
| 20-16-123-001-0000 20-16-200-006-0000 | 5801 S LOWE AVE 5525 S STEWART AVE | Owned by City Owned by City | - | RS-3 | 20 ENGLEWOOD 20 ENGLEWOOD | Unverified Unverified | |
| 20-15-117-022-0000 | 5746 S CALUMET AVE | Owned by City | - | B3-3 | 20 WASHINGTON PARK | Unverified | |
| 20-16-415-020-0000 | 327 W 61ST ST | Owned by City | - | RS-3 | 20 ENGLEWOOD | | _ |
| 20-15-121-018-0000 | 5812 S INDIANA AVE | Owned by City | - | RM-5 | 20 WASHINGTON PARK | Unverified | |
| 20-15-123-020-0000 | 5850 S CALUMET AVE | Owned by City | - | RM-5 | 20 WASHINGTON PARK | Unverified | |
| 20-15-123-021-0000 | 5809 S PRAIRIE AVE | Owned by City | - | B3-3 | 20 WASHINGTON PARK | Unverified | |
| 20-16-112-009-0000 | 5731 S HALSTED ST | Owned by City | - | C1-2 | 20 ENGLEWOOD | Unverified | |
| 20-16-405-032-0000 | 37 W 59TH ST | Owned by City | - | C1-2 | 20 WASHINGTON PARK | Unverified | |
| 20-16-409-009-0000 | 335 W 60TH PL | Owned by City | - | RS-3 | 20 ENGLEWOOD | Unverified | 2/5/2002 |
| 20-16-414-024-0000 20-08-123-028-0000 | 6004 S STATE ST 1238 W 50TH ST | Owned by City Owned by City | - | C1-2 RS-3 | 20 WASHINGTON PARK 20 NEW CITY | Verified Unverified | 2/5/2002 - |
| 20-16-212-004-0000 | 5713 S WENTWORTH AVE | Owned by City | - | C1-1 | 20 ENGLEWOOD | Partially Verified | |
| 20-08-122-011-0000 | 4959 S LOOMIS BLVD | Owned by City | - | RT-4 | 20 NEW CITY | Unverified | _ |
| 20-08-429-008-0000 | 927 W 54TH PL | Owned by City | - | RS-3 | 20 NEW CITY | Unverified | |
| 20-15-111-022-0000 | 5656 S CALUMET AVE | Owned by City | - | RM-5 | 20 WASHINGTON PARK | Unverified | |
| 20-15-112-001-0000 | 5601 S CALUMET AVE | Owned by City | - | RM-5 | 20 WASHINGTON PARK | Unverified | |
| 20-08-104-044-0000 | 4758 S ADA ST | Owned by City | - | RS-3 | 20 NEW CITY | Unverified | |
| 20-08-309-027-0000 | 5212 S LAFLIN ST | Owned by City | - | RS-3 | 20 NEW CITY | Unverified | |
| 20-15-310-021-0000 20-15-101-006-0000 | 6020 S CALUMET AVE | Owned by City | - | RM-5 | 20 WASHINGTON PARK 20 WASHINGTON PARK | Unverified | |
| 20-08-421-059-0000 | 5551 S WABASH AVE 917 W 53RD PL | Owned by City Owned by City | - | RT-4 RS-3 | 20 NEW CITY | Unverified Unverified | |
| 20-08-214-014-0000 | 5037 S RACINE AVE | Owned by City | _ | RS-3 | 20 NEW CITY | Unverified | |
| 20-08-128-011-0000 | 5027 S LOOMIS BLVD | Owned by City | - | RS-3 | 20 NEW CITY | Unverified | |
| 20-08-128-013-0000 | 5033 S LOOMIS BLVD | Owned by City | - | RS-3 | 20 NEW CITY | Unverified | |
| 20-08-128-031-0000 | 5024 S ADA ST | Owned by City | - | RS-3 | 20 NEW CITY | Unverified | |
| 20-08-426-022-0000 | 5418 S MORGAN ST | Owned by City | - | RS-3 | 20 NEW CITY | Unverified | - |
| 20-08-426-024-0000 | 5422 S MORGAN ST | Owned by City | - | RS-3 | 20 NEW CITY | Unverified | |
| 20-08-219-027-0000 | 836 W 50TH PL | Owned by City | - | RS-3 | 20 NEW CITY | Onvermen | |
| 20-08-402-037-0000 20-08-402-045-0000 | 5138 S CARPENTER ST 5158 S CARPENTER ST | Owned by City | - | RS-3 RS-3 | 20 NEW CITY 20 NEW CITY | Unverified Unverified | - |
| 20-08-117-009-0000 | 4931 S JUSTINE ST | Owned by City Owned by City | - | RT-4 | 20 NEW CITY | Unverified | |
| 20-08-118-012-0000 | 1432 W 49TH PL | Owned by City | _ | RT-4 | 20 NEW CITY | Unverified | _ |
| 20-09-316-018-0000 | 5345 S HALSTED ST | Owned by City | - | C1-2 | 20 NEW CITY | Unverified | |
| 20-08-129-022-0000 | 5008 S THROOP ST | Owned by City | - | RS-3 | 20 NEW CITY | Unverified | |
| 20-08-129-024-0000 | 5012 S THROOP ST | Owned by City | - | RS-3 | 20 NEW CITY | Unverified | |
| 20-15-300-009-0000 | 5939 S STATE ST | Owned by City | - | B1-2 | 20 WASHINGTON PARK | Onvermen | - |
| 20-15-300-014-0000 | 5916 S WABASH AVE | Owned by City | - | RT-4 | 20 WASHINGTON PARK | Unverified | - |
| 20-15-301-010-0000 | 5908 S MICHIGAN AVE | Owned by City | - | RM-5 | 20 WASHINGTON PARK | Unverified | - |
| 20-08-129-032-0000 20-08-303-008-0000 | 5034 S THROOP ST 1409 W 51ST ST | Owned by City Owned by City | - | RS-3 B3-2 | 20 NEW CITY 20 NEW CITY | Unverified Unverified | |
| 20-08-305-033-0000 | 1409 W 5151 ST 5140 S THROOP ST | Owned by City Owned by City | _ | B3-2 RT-4 | 20 NEW CITY 20 NEW CITY | Unverified | |
| 20-08-129-039-0000 | 1320 W 51ST ST | Owned by City | - | B3-2 | 20 NEW CITY | Unverified | |
| 20-08-130-005-0000 | 5013 S THROOP ST | Owned by City | - | RS-3 | 20 NEW CITY | Unverified | - |
| 20-08-130-019-0000 | 5000 S ELIZABETH ST | Owned by City | - | RS-3 | 20 NEW CITY | Unverified | - |
| 20-09-324-035-0000 | 5404 S UNION AVE | Owned by City | - | RS-3 | 20 NEW CITY | Unverified | |
| 20-09-300-010-0000 | 5127 S HALSTED ST | Owned by City | - | C1-2 | 20 NEW CITY | Unverified | - |
| 20-09-300-018-0000 | 5149 S HALSTED ST | Owned by City | - | C1-2 | 20 NEW CITY | Unverified | - |
| 20-15-109-052-0000 | 5648 S INDIANA AVE | Owned by City | - | RM-5 | 20 WASHINGTON PARK | Unverified | - |
| 20-22-230-035-0000 | 702 E 67TH ST | Owned by City | - | RT-4 | 20 WOODLAWN | Unverified | - |
| 20-22-402-017-0000 20-23-213-047-0000 | 6749 S RHODES AVE 6506 S DORCHESTER AVE | Owned by City Owned by City | - | RS-3 RS-2 | 20 WOODLAWN 20 WOODLAWN | Unverified Unverified | - - |
| 20-23-213-047-0000 | 6342 S LANGLEY AVE | Owned by City | _ | RT-4 | 20 WOODLAWN | Unverified | |
| 20-22-203-032-0000 | | | | | | | |
| 20-22-203-032-0000 | 0342 3 DANGLET AVE | | | | | | |

| 20-23-110-013-0000 | 6439 S UNIVERSITY AVE | Owned by City | - | RT-4 | 20 WOODLAWN | Unverified | - |
|------------------------------------------------------------------------------------------------------------------------------------------------------------------------------------------------------------------------------------------------------------------------------------------------------------------------------------------------------------------------------------------------------------------------------------------------------------------------------------------------------------------------------------------------------------------------------------------------------------------------------------------------------------------------------------------------------------------------------------------------------------------------------------------------------------------------------------------------------------------------------------------------------------------------------------------------------------------------------------------------------------------------------------------------------------------------------------------------------------------------------------------------------------------------------------------------------------------------------------------------------------------------------------------------------------|-------------------------------------------------------------------------------------------------------------------------------------------------------------------------------------------------------------------------------------------------------------------------------------------------------------------------------------------------------------------------------------------------------------------------------------------------------------------------------------------------------------------------------------------------------------------------------------------------------------------------------------------------------------------------------------------------------------------------------------------------------------------------------------------------------------------------------------------------------------------------------------------------------------------------------------------------------------------------------------------------------------------------------------------------------------------------------------------------------------------------------------------------------------------------------------------------------------------------------|-------------------------------------------------------------------------------------------------------------------------------------------------------------------------------------------------------------------------------------------------------------------------------------------------------------------------------------------------------------------------------------------------------------------------------------------------------------------------------------------------------------------------------------------------------------------------------------------------------------------------------------------------------------------------------------------------------------------------------------------------------------------------------------------------------------------------------------------------------------------------------------------------------------------------------------------------------------------------------------------------------------------------------------------------------------------------------------------------------------------------------------------------------------------------------------------------------------------------------------------------------------------------------------------------------------------------------------------------------------------------------------------------------------------------------------------------------------------------------------------------------------------------------------------------------------------------------------------------------------------------------------------------------------------------------------------------------------------------------------------------------------------------------------------------------------------------------------|-----------------------|------------------------------------------------------------------------------------------------------------------------------------------------------------------------------------------------------------------------------------------------------------------------------------------------------------------------------------------------------------------------------------------------------------------------------------------------------------------------------------------------------------------------------------------------------------------------------------------------------------------------------------------------------------------------------------------------------------------------------------------------------------------------------------------------------------------------------------------------------------------------------------------------------------------------------------------------------------------------------------------------------------------------------------------------------------------------------------------------------------------------------------------------------------------------------------------------------------------------------|--------------------------------------------------------------------------------------------------------------------------------------------------------------------------------------------------------------------------------------------------------------------------------------------------------------------------------------------------------------------------------------------------------------------------------------------------------------------------------------------------------------------------------------------------------------------------------------------------------------------------------------------------------------------------------------------------------------------------------------------------------------------------------------------------------------------------------------------------------------------------------------------------------------------------------------------------------------------------------------------------------------------------------------------------------------------------------------------------------------------------------------------------------------------------------------------------------------------------------------------------------------------------------------------------------------------------------------------------------------------------------------------------------------------------------------------------------------------------------------------------------------------------------------------------------------------------------------------------------------------------------------------------------------------------------------------------------------------------------------------------------------------------------------------------------------------------------------------------------------------------------------------------------------------------------------------------------------------------------------------------------------------------------------------------------------------------------------------------------------------------------|------------------------------------------------------------------------------------------------------------------------------------------------------------------------------------------------------------------------------------------------------------------------------------------------------------------------------------------------------------------------------------------------------------------------------------------------------------------------------------------------------------------------------------------------------------------------------------------------------------------------------------------------------------------------------------------------------------------------------------------------------------------------------------------------------------------------------------------------------------------------------------------------|------------------------|
| 20-21-204-034-0000 | 6216 S STEWART AVE | Owned by City | - | RS-3 | 20 ENGLEWOOD | Unverified | |
| 20-21-208-012-0000 | 6500 S HARVARD AVE | Owned by City | - | RT-4 | 20 ENGLEWOOD | Unverified | |
| 20-22-213-035-0000 20-15-117-027-0000 | 640 E 65TH ST 340 E 58TH ST | Owned by City | - | RT-4 B3-3 | 20 WOODLAWN 20 WASHINGTON PARK | Unverified Unverified | - |
| | | Owned by City | - | RS-3 | | | 4/20/2005 |
| 20-16-218-039-0000 20-14-309-002-0000 | 5766 S LA SALLE ST 6107 S INGLESIDE AVE | Owned by City Owned by City | - | RM-5 | 20 ENGLEWOOD 20 WOODLAWN | Verified Unverified | 4/20/2005 - |
| 20-14-318-019-0000 | 6212 S WOODLAWN AVE | Owned by City | _ | RM-5 | 20 WOODLAWN | Unverified | _ |
| 20-15-312-032-0000 | 6148 S STATE ST | Owned by City | | M1-2 | 20 GREATER GRAND CROSSING | Unverified | _ |
| 20-15-312-007-0000 | 6133 S STATE ST | Owned by City | - | M1-2 | 20 WASHINGTON PARK | Unverified | _ |
| 20-22-227-021-0000 | 536 E 67TH ST | Owned by City | - | RT-4 | 20 WOODLAWN | Verified | 6/12/2002 - |
| 20-16-300-076-0000 | 5920 S UNION AVE | Owned by City | - | RS-3 | 20 ENGLEWOOD | Unverified | |
| 20-16-302-035-0000 | 617 W 59TH ST | Owned by City | - | M1-2 | 20 ENGLEWOOD | Unverified | - |
| 20-21-116-012-0000 | 6523 S EMERALD AVE | Owned by City | - | RT-4 | 20 ENGLEWOOD | Unverified | - |
| 20-21-113-016-0000 | 6447 S NORMAL BLVD | Owned by City | - | RT-4 | 20 ENGLEWOOD | Unverified | - |
| 20-21-113-015-0000 | 6447 S NORMAL BLVD | Owned by City | - | RT-4 | 20 ENGLEWOOD | Unverified | - |
| 20-16-320-018-0000 | 426 W 62ND ST | Owned by City | - | RS-3 | 20 ENGLEWOOD | Unverified | |
| 20-16-313-023-0000 | 542 W 61ST ST | Owned by City | - | RS-3 | 20 ENGLEWOOD | Unverified | - |
| 20-16-220-035-0000 | 5760 S LAFAYETTE AVE | Owned by City | Υ | RS-3 RS-3 | 20 WASHINGTON PARK | Unverified | 3/5/2002 - |
| 20-08-420-008-0000 20-16-325-016-0000 | 835 W 53RD ST 501 W ENGLEWOOD AVE | Owned by City Owned by City | - | RS-3 | 20 NEW CITY 20 ENGLEWOOD | Verified Verified | 12/5/1999 - |
| 20-09-308-022-0000 | 5204 S EMERALD AVE | Owned by City | - | RS-3 | 20 NEW CITY | Verified | 2/20/1991 - |
| 20-23-115-030-0000 | 6532 S ELLIS AVE | Owned by City | _ | RT-4 | 20 WOODLAWN | Partially Verified | |
| 20-23-111-008-0000 | 6449 S MINERVA AVE | Owned by City | - | RT-4 | 20 WOODLAWN | Partially Verified | _ |
| 20-23-110-038-0000 | 6458 S UNIVERSITY AVE | Owned by City | - | RT-4 | 20 WOODLAWN | Partially Verified | - |
| 20-23-111-007-0000 | 6447 S MINERVA AVE | Owned by City | - | RT-4 | 20 WOODLAWN | Partially Verified | |
| 20-23-105-011-0000 | 6351 S INGLESIDE AVE | Owned by City | - | RT-4 | 20 WOODLAWN | Partially Verified | - |
| 20-23-100-009-0000 | 6326 S MARYLAND AVE | Owned by City | - | B3-3 | 20 WOODLAWN | Partially Verified | - |
| 20-14-316-008-0000 | 6241 S ELLIS AVE | Owned by City | - | RM-5 | 20 WOODLAWN | Partially Verified | - |
| 20-14-317-024-0000 | 6240 S UNIVERSITY AVE | Owned by City | - | PD 723 | 20 WOODLAWN | Partially Verified | - |
| 20-14-315-019-0000 | 6220 S ELLIS AVE | Owned by City | - | PD 1182 | 20 WOODLAWN | Partially Verified | |
| 20-14-316-019-0000 | 6218 S GREENWOOD AVE | Owned by City | - | RM-5 | 20 WOODLAWN | Partially Verified | |
| 20-22-220-026-0000 | 6518 S CHAMPLAIN AVE | Owned by City | - | RT-4 | 20 WOODLAWN | Verified | 6/21/1995 - |
| 20-16-100-056-0000 | 5618 S EMERALD AVE | Owned by City | - | RS-3 | 20 ENGLEWOOD | Unverified | |
| 20-22-405-023-0000 | 6708 S EVANS AVE | Owned by City | - | RS-3 | 20 WOODLAWN 20 WOODLAWN | Unverified | - |
| 20-22-220-008-0000 20-20-223-033-0000 | 6525 S ST LAWRENCE AVE 6555 S HALSTED ST | Owned by City Owned by City | - | RT-4 B3-2 | 20 WOODLAWN 20 ENGLEWOOD | Unverified Partially Verified | |
| 20-28-311-047-0000 | 5256 S LOOMIS BLVD | Owned by City | | B1-2 | 20 NEW CITY | Verified | 5/17/1996 - |
| 20-21-105-041-0000 | 410 W 64TH ST | Owned by City | _ | RT-4 | 20 ENGLEWOOD | Partially Verified | 3/17/1330 |
| 20-21-104-002-0000 | 603 W 63RD ST | Owned by City | _ | B3-3 | 20 ENGLEWOOD | Partially Verified | _ |
| 20-09-316-005-0000 | 5311 S HALSTED ST | Owned by City | - | C1-2 | 20 NEW CITY | Verified | 2/5/2002 - |
| 20-16-316-025-0000 | 524 W 61ST PL | Owned by City | - | RS-3 | 20 ENGLEWOOD | Partially Verified | - |
| 20-16-317-010-0000 | 427 W 61ST ST | Owned by City | - | RS-3 | 20 ENGLEWOOD | Partially Verified | - |
| 20-16-317-028-0000 | 6100 S STEWART AVE | Owned by City | - | RS-3 | 20 ENGLEWOOD | Partially Verified | |
| 20-21-208-006-0000 | 6527 S STEWART AVE | Owned by City | - | RT-4 | 20 ENGLEWOOD | Verified | 11/17/1998 - |
| 20-08-125-005-0000 | 5009 S JUSTINE ST | Owned by City | - | RT-4 | 20 NEW CITY | Verified | 6/26/2002 - |
| 20-15-111-009-0000 | 5645 S PRAIRIE AVE | Owned by City | - | RM-5 | 20 WASHINGTON PARK | Verified | 8/7/2000 - |
| 20-21-204-029-0000 | 6206 S STEWART AVE | Owned by City | - | RS-3 | 20 ENGLEWOOD | Verified | 9/27/1994 - |
| 20-08-407-014-0000 | 821 W 51ST PL | Owned by City | - | RS-3 | 20 NEW CITY | Verified | 2/5/2002 - |
| | | | | | | | |
| 20-15-124-015-0000 | 5800 S DR MARTIN LUTHER KING JR DR | Owned by City | - | RM-5 | 20 WASHINGTON PARK | Verified | 1/12/1995 - |
| 20-08-221-013-0000 | 825 W 50TH PL | Owned by City | - | RS-3 | 20 NEW CITY | Verified | 2/25/2000 - |
| 20-08-221-013-0000 20-15-422-027-0000 | 825 W 50TH PL 700 E 63RD ST | Owned by City Owned by City | - - - | RS-3 B3-3 | 20 NEW CITY 20 WOODLAWN | Verified Verified | |
| 20-08-221-013-0000 20-15-422-027-0000 20-23-220-003-0000 | 825 W 50TH PL 700 E 63RD ST 1403 E 65TH PL | Owned by City Owned by City Owned by City | - | RS-3 B3-3 RM-5 | 20 NEW CITY 20 WOODLAWN 20 WOODLAWN | Verified Verified Unverified | 2/25/2000 - |
| 20-08-221-013-0000 20-15-422-027-0000 20-23-220-003-0000 20-23-212-016-0000 | 825 W 50TH PL 700 E 63RD ST 1403 E 65TH PL 6447 S KIMBARK AVE | Owned by City Owned by City Owned by City Owned by City | | RS-3 B3-3 RM-5 RS-2 | 20 NEW CITY 20 WOODLAWN 20 WOODLAWN 20 WOODLAWN | Verified Verified Unverified Unverified | 2/25/2000 - |
| 20-08-221-013-0000 20-15-422-027-0000 20-23-220-003-0000 20-23-212-016-0000 20-23-102-008-0000 | 825 W 50TH PL 700 E 63RD ST 1403 E 65TH PL 6447 S KIMBARK AVE 6441 S COTTAGE GROVE AVE | Owned by City Owned by City Owned by City Owned by City Owned by City | - | RS-3 B3-3 RM-5 RS-2 B3-2 | 20 NEW CITY 20 WOODLAWN 20 WOODLAWN 20 WOODLAWN 20 WOODLAWN | Verified Verified Unverified Unverified Unverified | 2/25/2000 - |
| 20-08-221-013-0000 20-15-422-027-0000 20-23-220-003-0000 20-23-212-016-0000 20-23-102-008-0000 20-23-106-043-0000 | 825 W SOTH PL 700 E 63RD ST 1403 E 65TH PL 6447 S KIMBARK AVE 6441 S COTTAGE GROVE AVE 6328 S GREENWOOD AVE | Owned by City Owned by City Owned by City Owned by City Owned by City Owned by City | - - - | RS-3 B3-3 RM-5 RS-2 B3-2 RT-4 | 20 NEW CITY 20 WOODLAWN 20 WOODLAWN 20 WOODLAWN 20 WOODLAWN 20 WOODLAWN | Verified Verified Unverified Unverified Unverified Unverified | 2/25/2000 - |
| 20-08-221-013-0000 20-15-422-027-0000 20-23-220-003-0000 20-23-212-016-0000 20-23-102-008-0000 | 825 W 50TH PL 700 E 63RD ST 1403 E 65TH PL 6447 S KIMBARK AVE 6441 S COTTAGE GROVE AVE | Owned by City Owned by City Owned by City Owned by City Owned by City Owned by City Owned by City | - - - | RS-3 B3-3 RM-5 RS-2 B3-2 | 20 NEW CITY 20 WOODLAWN 20 WOODLAWN 20 WOODLAWN 20 WOODLAWN | Verified Verified Unverified Unverified Unverified | 2/25/2000 - |
| 20-08-221-013-0000 20-15-422-027-0000 20-23-220-003-0000 20-23-212-016-0000 20-23-102-008-0000 20-23-106-043-0000 20-23-108-014-0000 | 825 W SOTH PL 700 E 63RD ST 1403 E 65TH PL 6447 S KIMBARK AVE 6441 S COTTAGE GROVE AVE 6328 S GREENWOOD AVE 6328 S WOODLAWN AVE | Owned by City Owned by City Owned by City Owned by City Owned by City Owned by City | - - - | RS-3 B3-3 RM-5 RS-2 B3-2 RT-4 PD 723 | 20 NEW CITY 20 WOODLAWN | Verified Verified Unverified Unverified Unverified Unverified Unverified | 2/25/2000 - |
| 20-08-221-013-0000 20-15-422-027-0000 20-23-220-003-0000 20-23-120-016-0000 20-23-102-008-0000 20-23-106-043-0000 20-23-108-014-0000 20-23-108-014-0000 | 825 W SOTH PL 700 E 63RD ST 1403 E 65TH PL 6447 S KIMBARK AVE 6441 S COTTAGE GROVE AVE 6328 S GREENWOOD AVE 6328 S WOODLAWN AVE 6315 S DREXEL AVE | Owned by City | - - - - | RS-3 B3-3 RM-5 RS-2 B3-2 RT-4 PD 723 B1-3 | 20 NEW CITY 20 WOODLAWN | Verified Verified Unverified | 2/25/2000 - |
| 20-08-221-013-0000 20-15-422-027-0000 20-23-220-003-0000 20-23-212-016-0000 20-23-102-008-0000 20-23-106-043-0000 20-23-108-014-0000 20-23-104-003-0000 20-23-101-039-0000 | 825 W 50TH PL 700 E 63RD ST 1403 E 65TH PL 6447 S KIMBARK AVE 6441 S COTTAGE GROVE AVE 6328 S GREENWOOD AVE 6328 S WOODLAWN AVE 6315 S DREXEL AVE 835 E 63RD ST | Owned by City Owned by City | - - - - - | RS-3 B3-3 RM-5 RS-2 B3-2 RT-4 PD 723 B1-3 B3-3 | 20 NEW CITY 20 WOODLAWN | Verified Verified Unverified | 2/25/2000 - |
| 20-08-221-013-0000 20-15-422-027-0000 20-23-220-003-0000 20-23-212-016-0000 20-23-102-008-0000 20-23-108-014-0000 20-23-104-003-0000 20-23-104-003-0000 20-23-106-038-0000 20-23-107-009-0000 20-14-318-015-0000 20-14-317-009-0000 | 825 W 50TH PL 700 E 63RD ST 1403 E 65TH PL 6447 S KIMBARK AVE 6441 S COTTAGE GROVE AVE 6328 S GREENWOOD AVE 6328 S GREENWO AVE 6328 S WOODLAWN AVE 6315 S DREXEL AVE 835 E 63RD ST 6300 S GREENWOOD AVE 1154 E 63RD ST 6239 S GREENWOOD AVE | Owned by City | - - - - - | RS-3 B3-3 RM-5 RS-2 B3-2 RT-4 PD 723 B1-3 B3-3 PD 723 PD 723 RM-5 | 20 NEW CITY 20 WOODLAWN | Verified Verified Unverified | 2/25/2000 - |
| 20-08-221-013-0000 20-15-422-027-0000 20-23-20-003-0000 20-23-212-016-0000 20-23-102-008-0000 20-23-106-043-0000 20-23-108-014-0000 20-23-104-003-0000 20-23-104-003-0000 20-23-106-038-0000 20-14-318-015-0000 20-14-318-015-0000 20-14-412-009-0000 | 825 W SOTH PL 700 E 63RD ST 1403 E 65TH PL 6447 S KIMBARK AVE 6441 S COTTAGE GROVE AVE 6328 S GREENWOOD AVE 6328 S WOODLAWN AVE 6315 S DREXEL AVE 835 E 63RD ST 6300 S GREENWOOD AVE 1154 E 63RD ST 6239 S GREENWOOD AVE | Owned by City | - - - - - | RS-3 B3-3 RM-5 RS-2 B3-2 RT-4 PD 723 B1-3 B3-3 PD 723 PD 723 RM-5 RM-5 | 20 NEW CITY 20 WOODLAWN | Verified Verified Unverified | 2/25/2000 - |
| 20-08-221-013-0000 20-15-422-027-0000 20-23-210-003-0000 20-23-102-008-0000 20-23-106-043-0000 20-23-106-043-0000 20-23-104-003-0000 20-23-104-003-0000 20-23-104-039-0000 20-14-318-015-0000 20-14-317-009-0000 20-14-317-009-0000 20-14-414-037-0000 | 825 W SOTH PL 700 E 63RD ST 1403 E 65TH PL 6447 S KIMBARK AVE 6441 S COTTAGE GROVE AVE 6328 S GREENWOOD AVE 6328 S WOODLAWN AVE 6315 S DREXEL AVE 835 E 63RD ST 6300 S GREENWOOD AVE 1154 E 63RD ST 6239 S GREENWOOD AVE 6236 S KIMBARK AVE 6066 S STATE ST | Owned by City | - - - - - | RS-3 B3-3 RM-5 RS-2 B3-2 RT-4 PD 723 B1-3 B3-3 PD 723 PD 723 RM-5 RM-5 C1-2 | 20 NEW CITY 20 WOODLAWN 20 WASHINGTON PARK | Verified Verified Verified Unverified | 2/25/2000 - |
| 20-08-221-013-0000 20-15-422-027-0000 20-23-220-003-0000 20-23-212-016-0000 20-23-102-008-0000 20-23-108-014-0000 20-23-104-003-0000 20-23-104-003-0000 20-23-106-038-0000 20-14-318-015-0000 20-14-317-009-0000 20-14-412-020-0000 20-16-414-037-0000 20-16-414-004-0000 | 825 W 50TH PL 700 E 63RD ST 1403 E 65TH PL 6447 S KIMBARK AVE 6441 S COTTAGE GROVE AVE 6328 S GREENWOOD AVE 6328 S GREENWOOD AVE 6315 S DREXEL AVE 833 E 63RD ST 6300 S GREENWOOD AVE 1154 E 63RD ST 6239 S GREENWOOD AVE 6236 S KIMBARK AVE 6066 S STATE ST 6107 S STEWART AVE | Owned by City | - - - - - | RS-3 B3-3 RM-5 RS-2 B3-2 RT-4 PD 723 B1-3 B3-3 PD 723 PD 723 PD 723 RM-5 RM-5 C1-2 RS-3 | 20 NEW CITY 20 WOODLAWN | Verified Verified Unverified | 2/25/2000 - |
| 20-08-221-013-0000 20-15-422-027-0000 20-23-20-003-0000 20-23-102-008-0000 20-23-102-008-0000 20-23-106-043-0000 20-23-108-014-0000 20-23-104-003-0000 20-23-104-003-0000 20-14-318-015-0000 20-14-318-015-0000 20-14-412-020-0000 20-16-414-037-00000 20-16-415-004-0000 20-15-116-001-0000 | 825 W SOTH PL 700 E 63RD ST 1403 E 65TH PL 6447 S KIMBARK AVE 6441 S COTTAGE GROVE AVE 6328 S GREENWOOD AVE 6328 S GREENWOOD AVE 6315 S DREXEL AVE 835 E 63RD ST 6300 S GREENWOOD AVE 1154 E 63RD ST 6239 S GREENWOOD AVE 6236 S KIMBARK AVE 6066 S STATE ST 6107 S STEWART AVE 5701 S INDIANA AVE | Owned by City | - - - - - | RS-3 B3-3 RM-5 RS-2 B3-2 RT-4 PD 723 B1-3 B3-3 PD 723 PD 723 RM-5 RM-5 C1-2 RS-3 RM-5 | 20 NEW CITY 20 WOODLAWN 20 WASHINGTON PARK 20 ENGLEWOOD 20 WASHINGTON PARK | Verified Verified Unverified | 2/25/2000 - |
| 20-08-221-013-0000 20-15-422-027-0000 20-23-210-003-0000 20-23-212-016-0000 20-23-102-008-0000 20-23-106-043-0000 20-23-106-043-0000 20-23-104-003-0000 20-23-104-003-0000 20-14-318-015-0000 20-14-317-009-0000 20-14-412-020-0000 20-16-415-004-0000 20-16-415-004-0000 20-16-100-059-0000 | 825 W SOTH PL 700 E 63RD ST 1403 E 65TH PL 6447 S KIMBARK AVE 6441 S COTTAGE GROVE AVE 6328 S GREENWOOD AVE 6328 S WOODLAWN AVE 6315 S DREXEL AVE 835 E 63RD ST 6300 S GREENWOOD AVE 1154 E 63RD ST 6239 S GREENWOOD AVE 6236 S KIMBARK AVE 6066 S STATE ST 6107 S STEWART AVE 5701 S INDIANA AVE 5624 S EMERALD AVE | Owned by City | | RS-3 B3-3 RM-5 RS-2 B3-2 RT-4 PD 723 B3-3 PD 723 RM-5 C1-2 RS-3 RM-5 RM-5 RM-5 RM-5 RM-5 RM-5 | 20 NEW CITY 20 WOODLAWN 20 WASHINGTON PARK 20 ENGLEWOOD | Verified Verified Verified Unverified | 2/25/2000 - |
| 20-08-221-013-0000 20-15-422-027-0000 20-23-212-016-0000 20-23-212-016-0000 20-23-102-008-0000 20-23-108-010-0000 20-23-104-003-0000 20-23-104-003-0000 20-23-106-038-0000 20-14-318-015-0000 20-14-317-009-0000 20-14-412-020-0000 20-16-415-004-0000 20-16-116-001-0000 20-16-116-001-0000 20-16-116-001-00000 20-16-110-059-00000 20-16-120-009-00000 | 825 W 50TH PL 700 E 63RD ST 1403 E 65TH PL 6447 S KIMBARK AVE 6441 S COTTAGE GROVE AVE 6328 S GREENWOOD AVE 6328 S GREENWOOD AVE 6315 S DREXEL AVE 833 E 63RD ST 6300 S GREENWOOD AVE 1154 E 63RD ST 6239 S GREENWOOD AVE 6236 S KIMBARK AVE 6066 S STATE ST 6107 S STEWART AVE 5701 S INDIANA AVE 5624 S EMBRALD AVE 5845 S HALSTED ST | Owned by City | - - - - - | RS-3 B3-3 RM-5 RS-2 B3-2 RT-4 PD 723 B1-3 B3-3 PD 723 PD 723 RM-5 RM-5 C1-2 RS-3 RM-5 RM-5 RM-5 RM-5 | 20 NEW CITY 20 WOODLAWN 20 ENGLEWOOD 20 ENGLEWOOD | Verified Verified Verified Unverified | 2/25/2000 - |
| 20-08-221-013-0000 20-15-422-027-0000 20-13-422-003-0000 20-23-212-016-0000 20-23-102-008-0000 20-23-102-008-0000 20-23-108-014-0000 20-23-104-003-0000 20-23-104-003-0000 20-14-318-015-0000 20-14-318-015-0000 20-14-412-020-0000 20-16-414-037-00000 20-16-415-004-0000 20-16-100-059-00000 20-16-100-059-00000 20-16-100-009-00000 20-16-110-009-00000 20-15-312-025-00000 | 825 W SOTH PL 700 E 63RD ST 1403 E 65TH PL 6447 S KIMBARK AVE 6441 S COTTAGE GROVE AVE 6328 S GREENWOOD AVE 6328 S GREENWOOD AVE 6315 S DREXEL AVE 835 E 63RD ST 6300 S GREENWOOD AVE 1154 E 63RD ST 6239 S GREENWOOD AVE 6236 S KIMBARK AVE 6066 S STATE ST 6107 S STEWART AVE 5701 S INDIANA AVE 5624 S EMERALD AVE 5845 S HALSTED ST 6255 S STATE ST | Owned by City | | RS-3 B3-3 RM-5 RS-2 B3-2 RT-4 PD 723 B3-3 PD 723 RM-5 C1-2 RS-3 RM-5 RM-5 RM-5 RM-5 RM-5 RM-5 | 20 NEW CITY 20 WOODLAWN 20 WASHINGTON PARK 20 ENGLEWOOD | Verified Verified Verified Unverified | 2/25/2000 - |
| 20-08-221-013-0000 20-15-422-027-0000 20-23-212-016-0000 20-23-212-016-0000 20-23-102-008-0000 20-23-108-010-0000 20-23-104-003-0000 20-23-104-003-0000 20-23-106-038-0000 20-14-318-015-0000 20-14-317-009-0000 20-14-412-020-0000 20-16-415-004-0000 20-16-116-001-0000 20-16-116-001-0000 20-16-116-001-00000 20-16-110-059-00000 20-16-120-009-00000 | 825 W 50TH PL 700 E 63RD ST 1403 E 65TH PL 6447 S KIMBARK AVE 6441 S COTTAGE GROVE AVE 6328 S GREENWOOD AVE 6328 S GREENWOOD AVE 6315 S DREXEL AVE 833 E 63RD ST 6300 S GREENWOOD AVE 1154 E 63RD ST 6239 S GREENWOOD AVE 6236 S KIMBARK AVE 6066 S STATE ST 6107 S STEWART AVE 5701 S INDIANA AVE 5624 S EMBRALD AVE 5845 S HALSTED ST | Owned by City | | RS-3 B3-3 RM-5 RM-5 RS-2 B3-2 RT-4 PD 723 B1-3 B3-3 PD 723 RM-5 RM-5 C1-2 RM-5 RM-5 RM-5 RM-5 RS-3 RM-5 RS-3 RM-5 RS-3 RM-5 RS-3 RM-5 RS-3 RM-5 RS-3 RM-5 RS-3 RM-5 RS-3 RM-5 RS-3 RM-5 RS-3 RM-5 RS-3 RM-5 RS-3 RM-5 RS-3 RM-5 RM-5 RM-5 RM-5 RM-5 RM-5 RM-5 RM-5 | 20 NEW CITY 20 WOODLAWN 20 WASHINGTON PARK 20 ENGLEWOOD 20 WASHINGTON PARK 20 ENGLEWOOD 20 ENGLEWOOD 20 ENGLEWOOD | Verified Verified Verified Unverified | 2/25/2000 - |
| 20-08-221-013-0000 20-15-422-027-0000 20-23-20-003-0000 20-23-212-016-0000 20-23-102-008-0000 20-23-106-043-0000 20-23-106-043-0000 20-23-108-014-0000 20-23-104-003-0000 20-14-318-015-0000 20-14-317-009-0000 20-16-414-037-0000 20-16-415-004-0000 20-16-116-001-0000 20-16-110-0059-0000 20-16-120-009-0000 20-16-120-009-0000 20-16-120-009-0000 20-16-120-009-0000 20-16-120-009-0000 20-16-120-000000 20-16-120-000000000000000000000000000000 | 825 W 50TH PL 700 E 63RD ST 1403 E 65TH PL 6447 S KIMBARK AVE 6441 S COTTAGE GROVE AVE 6328 S GREENWOOD AVE 6328 S GREENWOOD AVE 6328 S WOODLAWN AVE 6315 S DREXEL AVE 835 E 63RD ST 6300 S GREENWOOD AVE 1154 E 63RD ST 6239 S GREENWOOD AVE 154 E 63RD ST 6239 S GREENWOOD AVE 6236 S KIMBARK AVE 6066 S STATE ST 6107 S STEWART AVE 5701 S INDIANA AVE 5624 S EMERALD AVE 5845 S HALSTED ST 6255 S STATE ST 325 W 615T ST | Owned by City | | RS-3 B3-3 RM-5 RS-2 B3-2 RT-4 PD 723 B1-3 B3-3 PD 723 PD 723 RM-5 C1-2 RS-3 M1-2 C1-2 RS-3 M1-2 C1-2 RS-3 | 20 NEW CITY 20 WOODLAWN 20 ENGLEWOOD 20 ENGLEWOOD 20 ENGLEWOOD 20 ENGLEWOOD 20 WASHINGTON PARK 20 ENGLEWOOD 20 WASHINGTON PARK 20 ENGLEWOOD 20 WASHINGTON PARK 20 ENGLEWOOD | Verified Verified Verified Unverified | 2/25/2000 - |
| 20-08-221-013-0000 20-15-422-027-0000 20-23-212-016-0000 20-23-212-016-0000 20-23-102-008-0000 20-23-108-010-0000 20-23-108-010-0000 20-23-108-010-0000 20-23-104-003-0000 20-23-104-038-0000 20-13-107-00000 20-14-117-009-0000 20-14-412-020-0000 20-16-415-004-0000 20-16-116-001-0000 20-16-116-001-0000 20-16-120-009-0000 20-16-120-009-0000 20-16-120-009-0000 20-16-120-009-0000 20-16-131-0025-0000 20-16-131-0025-0000 20-16-131-0025-0000 20-16-131-003-0000 20-15-132-033-0000 20-15-132-033-0000 20-15-132-005-0000 | 825 W 50TH PL 700 E 63RD ST 1403 E 65TH PL 6447 S KIMBARK AVE 6441 S COTTAGE GROVE AVE 6328 S GREENWOOD AVE 6328 S GREENWOOD AVE 6328 S GREENWOOD AVE 1532 S DREXEL AVE 835 E 63RD ST 6300 S GREENWOOD AVE 154 E 63RD ST 6239 S GREENWOOD AVE 16236 S KIMBARK AVE 6066 S STATE ST 6107 S STEWART AVE 5701 S INDIANA AVE 5845 S HALSTED ST 6255 S STATE ST 525 W 61ST ST 6145 S PRINCETON AVE 5801 S INDIANA AVE | Owned by City | | RS-3 B3-3 RM-5 RS-2 B3-2 RT-4 PD 723 B1-3 B3-3 PD 723 PD 723 RM-5 RM-5 RM-5 RM-5 C1-2 RS-3 RM-5 RM-5 RM-5 RM-5 RM-5 RM-5 RM-5 RM-5 | 20 NEW CITY 20 WOODLAWN 20 WASHINGTON PARK 20 ENGLEWOOD 20 WASHINGTON PARK 20 ENGLEWOOD 20 WASHINGTON PARK 20 WOODLAWN | Verified Verified Verified Unverified | 2/25/2000 - |
| 20-08-221-013-0000 20-15-422-027-0000 20-23-220-003-0000 20-23-212-016-0000 20-23-102-008-0000 20-23-106-043-0000 20-23-104-003-0000 20-23-104-003-0000 20-23-104-003-0000 20-13-104-003-0000 20-14-318-015-0000 20-14-317-009-0000 20-16-415-004-0000 20-15-116-001-0000 20-15-116-001-0000 20-15-312-025-0000 20-16-415-021-0000 20-16-415-021-0000 20-16-115-011-0000 20-15-312-025-0000 20-16-415-021-0000 20-16-415-021-0000 20-16-415-031-0000 20-16-415-031-0000 20-15-122-033-0000 20-15-122-033-0000 20-15-403-0317-0000 | 825 W 50TH PL 700 E 63RD ST 1403 E 65TH PL 6447 S KIMBARK AVE 6441 S COTTAGE GROVE AVE 6328 S GREENWOOD AVE 6328 S GREENWOOD AVE 6328 S GREENWOOD AVE 6315 S DREXEL AVE 833 E 63RD ST 6300 S GREENWOOD AVE 1154 E 63RD ST 6300 S GREENWOOD AVE 6236 S KIMBARK AVE 6066 S STATE ST 6107 S STEWART AVE 5701 S INDIANA AVE 5804 S EMERALD AVE 5845 S HALSTED ST 6255 S STATE ST 325 W 61ST ST 6145 S PRINCETON AVE 5801 S INDIANA AVE 6041 S EBERHART AVE 6041 S EBERHART AVE | Owned by City | | RS-3 B3-3 RM-5 RS-2 B3-2 RT-4 PD 723 B1-3 B3-3 PD 723 PD 723 RM-5 C1-2 RS-3 RM-5 C1-2 C1-2 RS-3 RS-3 RS-3 RS-3 RS-3 RS-3 RS-3 RS-3 | 20 NEW CITY 20 WOODLAWN 20 WASHINGTON PARK 20 ENGLEWOOD 20 WASHINGTON PARK 20 OODLAWN 20 WOODLAWN | Verified Verified Verified Unverified | 2/25/2000 - |
| 20-08-221-013-0000 20-15-402-0000 20-13-422-007-0000 20-23-212-016-0000 20-23-102-008-0000 20-23-106-043-0000 20-23-108-014-0000 20-23-108-013-0000 20-23-104-003-0000 20-23-104-003-0000 20-14-318-015-0000 20-14-318-015-0000 20-14-412-020-0000 20-16-414-037-0000 20-16-415-004-0000 20-16-100-059-0000 20-16-415-004-0000 20-16-415-021-0000 20-16-415-021-0000 20-16-415-021-0000 20-16-415-021-0000 20-16-415-021-0000 20-16-415-021-0000 20-16-415-021-00000 20-15-403-017-00000 20-15-403-017-00000 20-15-403-017-00000 20-15-403-017-00000 20-15-403-017-00000 20-15-403-017-00000 20-15-403-017-00000 20-15-406-007-00000 | 825 W SOTH PL 700 E 63RD ST 1403 E 65TH PL 6447 S KIMBARK AVE 6441 S COTTAGE GROVE AVE 6328 S GREENWOOD AVE 6328 S GREENWOOD AVE 6328 S GREENWOOD AVE 6315 S DREXEL AVE 835 E 63RD ST 6300 S GREENWOOD AVE 1154 E 63RD ST 6239 S GREENWOOD AVE 6236 S KIMBARK AVE 6066 S STATE ST 6107 S STEWART AVE 5701 S INDIANA AVE 5701 S INDIANA AVE 5624 S EMERALD AVE 5845 S HALSTED ST 6255 S STATE ST 325 W 61ST ST 6145 S PRINCETON AVE 5801 S INDIANA AVE 6041 S EBERHART AVE 6048 S ST LAWRENCE AVE 6048 S ST LAWRENCE AVE | Owned by City | | RS-3 B3-3 RM-5 RS-2 B3-2 RT-4 PD 723 B1-3 B3-3 PD 723 PD 723 RM-5 C1-2 RS-3 RM-5 RS-3 RM-5 RS-3 RM-5 RS-3 RM-5 RS-3 RM-5 RS-3 RM-5 RS-3 RM-5 RS-3 RM-5 RS-3 RM-5 RS-3 RM-5 RS-3 RM-5 RS-3 RM-5 RS-3 RM-5 RS-3 RM-5 RS-3 RM-5 | 20 NEW CITY 20 WOODLAWN 20 WASHINGTON PARK 20 ENGLEWOOD 20 WASHINGTON PARK 20 ENGLEWOOD 20 ENGLEWOOD 20 ENGLEWOOD 20 WASHINGTON PARK 20 WOODLAWN 20 WOODLAWN 20 WOODLAWN | Verified Verified Verified Unverified | 2/25/2000 - |
| 20-08-221-013-0000 20-15-422-027-0000 20-23-212-016-0000 20-23-212-016-0000 20-23-102-008-0000 20-23-108-010-0000 20-23-108-010-0000 20-23-108-010-0000 20-23-104-003-0000 20-23-106-038-0000 20-13-10-039-0000 20-14-317-009-0000 20-14-412-020-0000 20-16-415-004-0000 20-15-116-001-0000 20-15-312-025-0000 20-16-418-004-0000 20-15-312-025-0000 20-16-418-004-0000 20-15-312-025-0000 20-16-418-004-0000 20-15-12-033-0000 20-15-404-032-0000 20-15-404-032-0000 20-15-406-007-00000 20-15-406-007-00000 20-15-406-007-00000 | 825 W 50TH PL 700 E 63RD ST 1403 E 65TH PL 6447 S KIMBARK AVE 6441 S COTTAGE GROVE AVE 6328 S GREENWOOD AVE 6328 S GREENWOOD AVE 6328 S GREENWOOD AVE 6315 S DREXEL AVE 835 E 63RD ST 6300 S GREENWOOD AVE 1154 E 63RD ST 6239 S GREENWOOD AVE 1639 S GREENWOOD AVE 1639 S GREENWOOD AVE 6236 S KIMBARK AVE 6066 S STATE ST 6107 S STEWART AVE 5701 S INDIANA AVE 5845 S HALSTED ST 6255 S STATE ST 325 W 61ST ST 6145 S PRINCETON AVE 5801 S INDIANA AVE 6041 S EBERHART AVE 6048 S ST LAWRENCE AVE 6048 S ST LAWRENCE AVE 6048 S ST CHAMPLAIN AVE 6048 S ST CHAMPLAIN AVE 6048 S ST CHAMPLAIN AVE 6045 S CHAMPLAIN AVE | Owned by City | | RS-3 B3-3 RM-5 RS-2 B3-2 RT-4 PD 723 B1-3 B3-3 PD 723 PD 723 RM-5 C1-2 RS-3 RM-5 C1-2 RS-3 RM-5 RM-5 RM-5 B3-3 RM-5 RM-5 RM-5 RM-5 RM-5 RM-5 RM-5 RM-5 | 20 NEW CITY 20 WOODLAWN 20 WASHINGTON PARK 20 ENGLEWOOD 20 ENGLEWOOD 20 ENGLEWOOD 20 ENGLEWOOD 20 ENGLEWOOD 20 ENGLEWOOD 20 WASHINGTON PARK 20 ENGLEWOOD 20 WASHINGTON PARK 20 ENGLEWOOD 20 WASHINGTON PARK 20 WOODLAWN 20 WOODLAWN 20 WOODLAWN 20 WOODLAWN 20 WOODLAWN | Verified Verified Verified Unverified | 2/25/2000 - |
| 20-08-221-013-0000 20-15-422-027-0000 20-13-422-007-0000 20-23-212-016-0000 20-23-102-008-0000 20-23-106-043-0000 20-23-108-010-0000 20-23-108-010-0000 20-23-108-038-0000 20-13-108-038-0000 20-14-318-015-0000 20-14-318-015-0000 20-16-415-001-0000 20-16-115-001-0000 20-16-115-001-0000 20-15-312-005-0000 20-16-418-001-0000 20-15-312-025-0000 20-16-418-001-0000 20-15-122-033-0000 20-15-408-001-0000 20-15-408-001-0000 20-15-408-001-0000 20-15-408-001-0000 20-15-408-001-0000 20-15-408-001-0000 20-15-408-001-0000 20-15-408-001-0000 20-15-408-001-0000 20-15-408-001-0000 20-15-408-001-0000 20-15-408-001-0000 20-15-410-188-0000 20-15-410-188-0000 20-15-410-188-0000 | 825 W 50TH PL 700 E 63RD ST 1403 E 65TH PL 6447 S KIMBARK AVE 6441 S COTTAGE GROVE AVE 6328 S GREENWOOD AVE 6328 S GREENWOOD AVE 6328 S GREENWOOD AVE 6315 S DREXEL AVE 833 E 63RD ST 6300 S GREENWOOD AVE 1154 E 63RD ST 6300 S GREENWOOD AVE 6236 S KIMBARK AVE 6066 S STATE ST 6107 S STEWART AVE 5701 S INDIANA AVE 5624 S EMERALD AVE 5845 S HALSTED ST 6255 S STATE ST 325 W 61ST ST 6155 S FRINCETON AVE 5801 S INDIANA AVE 6041 S EBERHART AVE 6041 S EBERHART AVE 6041 S TAWRENCE AVE 6041 S TAWRENCE AVE 6041 S CHAMPLAIN AVE | Owned by City | | RS-3 B3-3 RM-5 RS-2 B3-2 RT-4 PD 723 B1-3 B3-3 PD 723 PD 723 RM-5 C1-2 RS-3 RM-5 RS-3 RM-5 RS-3 RS-3 RS-3 RS-3 RM-5 RS-3 RM-5 RS-3 RS-3 RM-5 RS-3 RS-3 RM-5 RS-3 RS-3 RM-5 RS-3 RS-3 RM-5 RS-3 RS-3 RS-3 RS-3 RS-3 RS-3 RS-3 RS-3 | 20 NEW CITY 20 WOODLAWN 20 WASHINGTON PARK 20 ENGLEWOOD 20 WASHINGTON PARK 20 WOODLAWN | Verified Verified Verified Unverified | 2/25/2000 - |
| 20-08-221-013-0000 20-15-402-0000 20-13-422-007-0000 20-23-212-016-0000 20-23-102-008-0000 20-23-102-008-0000 20-23-106-043-0000 20-23-108-014-0000 20-23-104-003-0000 20-23-104-003-0000 20-14-318-015-0000 20-14-318-015-0000 20-14-412-020-0000 20-16-414-037-0000 20-16-415-004-0000 20-15-116-001-0000 20-16-415-004-0000 20-16-415-004-0000 20-15-312-025-0000 20-16-415-021-00000 20-15-312-025-0000 20-16-415-004-0000 20-15-403-017-00000 20-15-403-017-00000 20-15-406-007-00000 20-15-406-007-00000 20-15-406-007-00000 20-15-406-007-00000 20-15-406-007-00000 20-15-406-0000000000000000000000000000000000 | 825 W SOTH PL 700 E 63RD ST 1403 E 65TH PL 6447 S KIMBARK AVE 6441 S COTTAGE GROVE AVE 6328 S GREENWOOD AVE 6328 S GREENWOOD AVE 6328 S GREENWOOD AVE 6315 S DREXEL AVE 835 E 63RD ST 6300 S GREENWOOD AVE 1154 E 63RD ST 6239 S GREENWOOD AVE 6236 S KIMBARK AVE 6066 S STATE ST 6107 S STEWART AVE 5701 S INDIANA AVE 5624 S EMERALD AVE 5845 S HAJSTE D ST 6255 S STATE ST 6145 S PRINCETON AVE 5801 S INDIANA AVE 6041 S EBERHART AVE 6041 S EBERHART AVE 6045 S CHAMPLAIN AVE | Owned by City | | RS-3 B3-3 RM-5 RS-2 B3-2 RT-4 PD 723 B1-3 B3-3 PD 723 PD 723 RM-5 C1-2 RS-3 RM-5 RS-3 RM-5 RS-3 RM-5 RS-3 RM-5 RS-3 RM-5 RS-3 RM-5 RS-3 RM-5 RS-3 RM-5 RS-3 RM-5 RS-3 RM-5 RS-3 RM-5 RS-3 RM-5 RS-3 RM-5 RS-3 RM-5 RS-3 RM-5 RS-3 RM-5 RS-3 RM-5 RS-3 RM-5 RS-3 RM-5 RS-3 RM-5 RS-3 RM-5 RS-3 RM-5 RS-3 RM-5 RS-3 RM-5 RS-3 RM-5 RS-3 RM-5 RS-3 RM-5 RS-3 RM-5 RS-3 RM-5 RS-3 RM-5 RS-3 RM-5 RS-3 RM-5 RS-3 RM-5 RS-3 RM-5 RS-3 RM-5 RS-3 RM-5 RS-3 RM-5 RS-3 RM-5 RS-3 RM-5 RS-3 RM-5 RS-3 RM-5 RS-3 RM-5 RS-3 RM-5 RS-3 RM-5 RS-3 RM-5 RS-3 RM-5 RS-3 RM-5 RS-3 RM-5 RS-3 RM-5 RS-3 RM-5 RS-3 RS-3 RM-5 RS-3 RS-3 RM-5 RS-3 RS-3 RM-5 RS-3 RS-3 RS-3 RS-3 RS-3 RS-3 RS-3 RS-3 | 20 NEW CITY 20 WOODLAWN 20 WASHINGTON PARK 20 ENGLEWOOD 20 WASHINGTON PARK 20 WOODLAWN 20 WASHINGTON PARK 20 ENGLEWOOD | Verified Verified Verified Unverified | 2/25/2000 - |
| 20-08-221-013-0000 20-15-422-027-0000 20-23-212-016-0000 20-23-212-016-0000 20-23-102-008-0000 20-23-108-010-0000 20-23-108-010-0000 20-23-108-010-0000 20-23-104-039-0000 20-23-101-039-0000 20-13-101-039-0000 20-14-117-009-0000 20-14-117-009-0000 20-16-415-004-0000 20-15-116-001-0000 20-15-116-001-0000 20-15-312-025-0000 20-16-312-025-0000 20-16-418-004-0000 20-15-312-033-0000 20-15-404-032-0000 20-15-404-032-0000 20-15-406-007-0000 20-15-406-007-0000 20-15-406-007-0000 20-15-406-007-0000 20-15-406-007-0000 20-16-405-046-0000 20-16-405-046-0000 20-16-409-004-0000 20-16-409-004-0000 20-16-409-004-0000 | 825 W 50TH PL 700 E 63RD ST 1403 E 65TH PL 6447 S KIMBARK AVE 6441 S COTTAGE GROVE AVE 6328 S GREENWOOD AVE 6328 S GREENWOOD AVE 6328 S GREENWOOD AVE 6315 S DREXEL AVE 835 E 63RD ST 6300 S GREENWOOD AVE 1154 E 63RD ST 6239 S GREENWOOD AVE 1154 E 63RD ST 6239 S GREENWOOD AVE 6236 S KIMBARK AVE 6066 S STATE ST 6107 S STEWART AVE 5701 S INDIANA AVE 5624 S EMBRALD AVE 5845 S HALSTED ST 6255 S STATE ST 325 W 61ST ST 6145 S PRINCETON AVE 5801 S INDIANA AVE 6048 S ST LAWRENCE AVE 6048 S ST LAWRENCE AVE 6048 S ST CHAWRENCE AVE 6045 S CHAMPLAIN AVE 6159 S RHODES AVE 5930 S LAFAVETTE AVE 349 W 60TH PL 326 W 58TH ST | Owned by City | | RS-3 B3-3 RM-5 RS-2 B3-2 RT-4 PD 723 B1-3 B1-3 PD 723 PD 723 PD 723 RM-5 C1-2 RS-3 RM-5 C1-2 RS-3 RM-5 RM-5 RM-5 RM-5 RM-5 RM-5 RM-5 RM-5 | 20 NEW CITY 20 WOODLAWN 20 WASHINGTON PARK 20 ENGLEWOOD 20 WASHINGTON PARK 20 WOODLAWN 20 RIGLEWOOD 20 ENGLEWOOD 20 ENGLEWOOD | Verified Verified Verified Unverified | 2/25/2000 - |
| 20-08-221-013-0000 20-15-422-027-0000 20-13-422-007-0000 20-23-212-016-0000 20-23-102-008-0000 20-23-108-0010 20-23-108-014-0000 20-23-108-010-0000 20-23-108-010-0000 20-23-108-0000 20-13-108-0000 20-14-118-015-0000 20-14-117-009-0000 20-16-415-004-0000 20-15-116-001-0000 20-15-116-001-0000 20-15-116-001-0000 20-15-112-0000 20-16-118-004-0000 20-15-112-0000 20-16-118-004-0000 20-15-112-0000 20-16-118-004-0000 20-15-122-033-0000 20-15-406-007-0000 20-15-406-007-0000 20-16-409-004-0000 20-16-409-004-0000 20-16-409-004-0000 20-16-409-004-0000 20-16-409-004-0000 20-16-409-004-0000 20-16-409-004-0000 20-16-419-004-00000 20-16-419-004-00000 20-16-419-004-00000 20-16-419-004-00000 20-16-419-004-00000 20-16-419-004-00000 20-16-419-015-00000 20-16-419-015-00000 | 825 W 50TH PL 700 E 63RD ST 1403 E 65TH PL 6447 S KIMBARK AVE 6441 S COTTAGE GROVE AVE 6328 S GREENWOOD AVE 6328 S GREENWOOD AVE 6328 S GREENWOOD AVE 6315 S DREXEL AVE 833 E 63RD ST 6300 S GREENWOOD AVE 1154 E 63RD ST 6300 S GREENWOOD AVE 6239 S STATE ST 6107 S STEWART AVE 5701 S INDIANA AVE 5645 S HALSTED ST 6255 S STATE ST 325 W 61ST ST 6155 S FRINCETON AVE 5801 S INDIANA AVE 6041 S EBERHART AVE 6041 S EBERHART AVE 6041 S EBERHART AVE 6041 S CHAMPLAIN AVE | Owned by City | | RS-3 B3-3 RM-5 RS-2 B3-2 RT-4 PD 723 B1-3 B3-3 PD 723 PD 723 RM-5 C1-2 RS-3 RM-5 RS-3 RM-5 RS-3 RS-3 RM-5 RS-3 RS-3 RM-5 RS-3 RS-3 RM-5 RS-3 RS-3 RM-5 RS-3 RS-3 RS-3 RS-3 RM-5 RS-3 RS-3 RS-3 RS-3 RS-3 RS-3 RS-3 RS-3 | 20 NEW CITY 20 WOODLAWN 20 WASHINGTON PARK 20 ENGLEWOOD 20 WASHINGTON PARK 20 WOODLAWN 20 WASHINGTON PARK 20 ENGLEWOOD | Verified Verified Verified Unverified | 2/25/2000 - |
| 20-08-221-013-0000 20-15-402-007-0000 20-13-402-007-0000 20-23-102-008-0000 20-23-102-008-0000 20-23-106-043-0000 20-23-108-014-0000 20-23-108-014-0000 20-23-104-003-0000 20-23-104-003-0000 20-13-104-038-0000 20-14-318-015-0000 20-14-318-015-0000 20-16-414-037-0000 20-16-414-037-0000 20-16-415-004-0000 20-15-116-001-0000 20-16-100-059-0000 20-16-415-021-0000 20-16-415-021-0000 20-16-415-021-0000 20-15-312-025-0000 20-16-415-021-0000 20-15-403-017-0000 20-15-403-017-0000 20-15-406-007-0000 20-15-406-007-0000 20-15-406-007-0000 20-16-409-004-0000 20-16-209-015-0000 20-16-419-004-0000 20-16-209-015-00000 20-16-414-026-0000 20-16-414-026-0000 20-16-414-026-0000 20-16-414-026-0000 20-16-414-026-0000 | 825 W SOTH PL 700 E 63RD ST 1403 E 65TH PL 6447 S KIMBARK AVE 6441 S COTTAGE GROVE AVE 6328 S GREENWOOD AVE 6328 S GREENWOOD AVE 6328 S GREENWOOD AVE 6315 S DREXEL AVE 835 E 63RD ST 6300 S GREENWOOD AVE 1154 E 63RD ST 6239 S GREENWOOD AVE 6236 S KIMBARK AVE 6066 S STATE ST 6107 S STEWART AVE 5701 S INDIANA AVE 5624 S EMERALD AVE 5845 S HAJSTED ST 6255 S STATE ST 6255 S STATE ST 6256 S STATE ST 6268 S STATE ST 627 S STEWART AVE 6041 S EMERALD AVE 5801 S INDIANA AVE 6041 S EBERHART AVE 6045 S CHAMPLAIN AVE 6045 S CHAMPLAIN AVE 6045 S CHAMPLAIN AVE 6199 S RHODES AVE 5930 S LEATAWETE AVE 6390 S LEATAWETE AVE 6390 W SETT ST 6130 S EVANS AVE 5325 S HAJSTED ST | Owned by City | | RS-3 B3-3 RM-5 RS-2 B3-2 RT-4 PD 723 B1-3 B3-3 PD 723 PD 723 RM-5 C1-2 RS-3 RM-5 RS-3 RM-5 RS-3 RM-5 RS-3 RM-5 RS-3 RM-5 RS-3 RM-5 RS-3 RM-5 RS-3 RM-5 RS-3 RM-5 RS-3 RM-5 RS-3 RM-5 RS-3 RM-5 RS-3 RM-5 RS-3 RM-5 RS-3 RM-5 RS-3 RM-5 RS-3 RM-5 RS-3 RM-5 RS-3 RM-5 RS-3 RM-5 RS-3 RM-5 RS-3 RM-5 RS-3 RM-5 RS-3 RM-5 RS-3 RM-5 RS-3 RM-5 RS-3 RM-5 RS-3 RM-5 RS-3 RM-5 RS-3 RM-5 RS-3 RM-5 RS-3 RM-5 RS-3 RM-5 RS-3 RM-5 RS-3 RM-5 RS-3 RM-5 RS-3 RM-5 RS-3 RM-5 RS-3 RM-5 RS-3 RM-5 RS-3 RM-5 RS-3 RM-5 RS-3 RM-5 RS-3 RM-5 RS-3 RM-5 RS-3 RM-5 RS-3 RM-5 RS-3 RM-5 RS-3 RM-5 RS-3 RM-5 RS-3 RM-5 RS-3 RM-5 RS-3 RM-5 RS-3 RS-3 RM-5 RS-3 RS-3 RM-5 RS-3 RS-3 RM-5 RS-3 RS-3 RS-3 RS-3 RS-3 RS-3 RS-3 RS-3 | 20 NEW CITY 20 WOODLAWN 20 WASHINGTON PARK 20 ENGLEWOOD 20 WASHINGTON PARK 20 ENGLEWOOD 20 ENGLEWOOD 20 WASHINGTON PARK 20 WOODLAWN 20 ENGLEWOOD 20 ENGLEWOOD 20 ENGLEWOOD 20 ENGLEWOOD 20 ENGLEWOOD | Verified Verified Verified Unverified | 2/25/2000 - |
| 20-08-221-013-0000 20-15-422-027-0000 20-13-422-007-0000 20-23-212-016-0000 20-23-102-008-0000 20-23-108-0010 20-23-108-014-0000 20-23-108-010-0000 20-23-108-010-0000 20-23-108-0000 20-13-108-0000 20-14-118-015-0000 20-14-117-009-0000 20-16-415-004-0000 20-15-116-001-0000 20-15-116-001-0000 20-15-116-001-0000 20-15-112-0000 20-16-118-004-0000 20-15-112-0000 20-16-118-004-0000 20-15-112-0000 20-16-118-004-0000 20-15-122-033-0000 20-15-406-007-0000 20-15-406-007-0000 20-16-409-004-0000 20-16-409-004-0000 20-16-409-004-0000 20-16-409-004-0000 20-16-409-004-0000 20-16-409-004-0000 20-16-409-004-0000 20-16-419-004-00000 20-16-419-004-00000 20-16-419-004-00000 20-16-419-004-00000 20-16-419-004-00000 20-16-419-004-00000 20-16-419-015-00000 20-16-419-015-00000 | 825 W 50TH PL 700 E 63RD ST 1403 E 65TH PL 6447 S KIMBARK AVE 6441 S COTTAGE GROVE AVE 6328 S GREENWOOD AVE 6328 S GREENWOOD AVE 6328 S GREENWOOD AVE 6315 S DREXEL AVE 833 E 63RD ST 6300 S GREENWOOD AVE 1154 E 63RD ST 6300 S GREENWOOD AVE 6239 S STATE ST 6107 S STEWART AVE 5701 S INDIANA AVE 5645 S HALSTED ST 6255 S STATE ST 325 W 61ST ST 6155 S FRINCETON AVE 5801 S INDIANA AVE 6041 S EBERHART AVE 6041 S EBERHART AVE 6041 S EBERHART AVE 6041 S CHAMPLAIN AVE | Owned by City | | RS-3 B3-3 RM-5 RS-2 B3-2 RT-4 PD 723 B1-3 B3-3 PD 723 PD 723 RM-5 C1-2 RS-3 RM-5 RS-3 RM-5 RS-3 RS-3 RM-5 RS-3 RS-3 RM-5 RS-3 RS-3 RM-5 RS-3 RS-3 RM-5 RS-3 RS-3 RS-3 RS-3 RM-5 RS-3 RS-3 RS-3 RS-3 RS-3 RS-3 RS-3 RS-3 | 20 NEW CITY 20 WOODLAWN 20 WASHINGTON PARK 20 ENGLEWOOD 20 ENGLEWOOD 20 ENGLEWOOD 20 ENGLEWOOD 20 ENGLEWOOD 20 ENGLEWOOD 20 WASHINGTON PARK 20 OODLAWN 20 WOODLAWN 20 ENGLEWOOD 20 ENGLEWOOD 20 ENGLEWOOD 20 ENGLEWOOD 20 WOODLAWN 20 WOODLAWN 20 WOODLAWN 20 WOODLAWN 20 ENGLEWOOD 20 ENGLEWOOD 20 ENGLEWOOD 20 ENGLEWOOD | Verified Verified Verified Unverified | 2/25/2000 - |
| 20-08-221-013-0000 20-15-422-027-0000 20-13-220-003-0000 20-23-1012-008-0000 20-23-102-008-0000 20-23-108-010-0000 20-23-108-010-0000 20-23-104-003-0000 20-23-104-003-0000 20-23-101-039-0000 20-14-318-015-0000 20-14-318-015-0000 20-14-317-009-0000 20-16-415-004-0000 20-15-116-001-0000 20-15-312-005-0000 20-15-312-005-0000 20-15-312-005-0000 20-15-312-005-0000 20-15-312-005-0000 20-15-404-0000 20-15-404-0000 20-15-408-0000 20-15-408-0000 20-15-408-0000 20-15-408-0000 20-15-408-0000 20-15-408-0000 20-15-418-0000 20-15-418-00000 20-15-418-00000 20-15-418-00000 20-15-418-00000 20-15-418-00000 20-15-418-00000 20-15-418-00000 20-15-418-00000 20-15-418-000000 20-15-418-000000 20-15-418-00000000000000000000000000000000000 | 825 W 50TH PL 700 E 63RD ST 1403 E 65TH PL 6447 S KIMBARK AVE 6441 S COTTAGE GROVE AVE 6328 S GREENWOOD AVE 6328 S GREENWOOD AVE 6328 S GREENWOOD AVE 6328 S GREENWOOD AVE 154 E 63RD ST 6300 S GREENWOOD AVE 1154 E 63RD ST 6239 S GREENWOOD AVE 6236 S KIMBARK AVE 6066 S STATE ST 6107 S STEWART AVE 5701 S INDIANA AVE 5845 S HALSTED ST 6255 S STATE ST 325 W 61ST ST 6145 S PRINCETON AVE 5801 S INDIANA AVE 6048 S ST LAWRENCE AVE 6049 S ST LAWRENCE AVE 6049 S ST LAWRENCE AVE 6049 S ST LAWRENCE AVE 6045 S CHAMPLAIN AVE 6159 S RHODES AVE 5303 S LAFAYETTE AVE 349 W 60TH PL 326 W 58TH ST 6130 S EVANS AVE 5525 S HALSTED ST 5751 S UNION AVE | Owned by City | | RS-3 B3-3 RM-5 RS-2 B3-2 RT-4 PD 723 B1-3 B3-3 PD 723 PD 723 PD 723 RM-5 C1-2 RS-3 RM-5 C1-2 RS-3 RM-5 RM-5 RM-5 RM-5 RM-5 RM-5 RM-5 RM-5 | 20 NEW CITY 20 WOODLAWN 20 WASHINGTON PARK 20 ENGLEWOOD 20 WASHINGTON PARK 20 WOODLAWN 20 ENGLEWOOD 20 ENGLEWOOD 20 ENGLEWOOD | Verified Verified Verified Verified Unverified | 2/25/2000 - 10/28/1998 |
| 20-08-221-013-0000 20-15-422-027-0000 20-13-220-003-0000 20-23-102-008-0000 20-23-102-008-0000 20-23-108-010-0000 20-23-108-010-0000 20-23-108-010-0000 20-23-108-010-0000 20-23-106-038-0000 20-14-318-015-0000 20-14-317-009-0000 20-14-317-009-0000 20-16-415-004-0000 20-15-116-001-0000 20-15-312-025-0000 20-16-312-025-0000 20-16-312-03-0000 20-15-312-03-0000 20-15-312-03-0000 20-15-404-032-0000 20-15-404-032-0000 20-15-406-007-0000 20-15-406-007-0000 20-15-406-007-0000 20-15-414-026-0000 20-15-414-026-0000 20-15-414-026-0000 20-16-414-021-0000 20-16-114-021-0000 20-16-114-021-0000 20-16-114-021-0000 20-16-114-021-0000 20-16-114-021-0000 20-16-114-021-0000 20-16-114-021-0000 20-16-114-021-0000 20-09-111-007-0000 20-09-111-007-0000 20-09-111-007-0000 | 825 W 50TH PL 700 E 63RD ST 1403 E 65TH PL 6447 S KIMBARK AVE 6441 S COTTAGE GROVE AVE 6328 S GREENWOOD AVE 6328 S GREENWOOD AVE 6328 S GREENWOOD AVE 6315 S DREXEL AVE 8335 E 63RD ST 6300 S GREENWOOD AVE 1154 E 63RD ST 6300 S GREENWOOD AVE 6239 S KIMBARK AVE 6066 S STATE ST 6107 S STEWART AVE 5701 S INDIANA AVE 5841 S T STEWART AVE 5701 S INDIANA AVE 5845 S HALSTED ST 6145 S PRINCETON AVE 5801 S INDIANA AVE 6048 S ST LAWRENCE AVE 6048 S ST LAWRENCE AVE 6045 S CHAMPLAIN AVE 6159 S RHODES AVE 5300 S LAFAYETTE AVE 349 W 60TH PL 326 W 58TH ST 6130 S EVANS AVE 5525 S HALSTED ST 5751 S UNION AVE 5003 S ASHLAND AVE | Owned by City | | RS-3 B3-3 RM-5 RS-2 B3-2 RT-4 PD 723 B1-3 B3-3 PD 723 PD 723 PD 723 RM-5 C1-2 RS-3 RM-5 C1-2 RS-3 RM-5 RS-3 RM-5 B3-3 RM-5 B3-3 RM-5 B3-3 RM-5 B3-3 RM-5 B3-3 RM-5 B3-3 RM-5 B3-3 RM-5 B3-3 RM-5 B3-3 RM-5 B3-3 RM-5 B3-3 RM-5 B3-3 RM-5 B3-3 RM-5 B3-3 RM-5 B3-3 RM-5 B3-3 RM-5 B3-3 RM-5 B3-3 RM-5 B3-3 RM-5 B3-3 RM-5 B3-3 RM-5 B3-3 RM-5 B3-3 RM-5 B3-3 RM-5 B3-3 RM-5 B3-3 RM-5 B3-3 RM-5 B3-3 RM-5 B3-3 RM-5 B3-3 RM-5 B3-3 RM-5 B3-3 RM-5 B3-3 RM-5 B3-3 RM-5 B3-3 RM-5 B3-3 RM-5 B3-3 RM-5 B3-3 RM-5 B3-3 RM-5 B3-3 RM-5 B3-3 RM-5 B3-3 RM-5 B3-3 RM-5 B3-3 RM-5 B3-3 RM-5 B3-3 RM-5 B3-3 RM-5 B3-3 RM-5 B3-3 RM-5 B3-3 RM-5 B3-3 RM-5 B3-3 RM-5 B3-3 RM-5 B3-3 RM-5 B3-3 RM-5 B3-3 RM-5 B3-3 RM-5 B3-3 RM-5 B3-3 RM-5 RS-3 RS-3 RS-3 RS-3 RS-3 RS-3 RS-3 RS-3 | 20 NEW CITY 20 WOODLAWN 20 WASHINGTON PARK 20 ENGLEWOOD 20 PASHINGTON PARK 20 ENGLEWOOD 20 WASHINGTON PARK 20 ENGLEWOOD 20 WASHINGTON PARK 20 ENGLEWOOD 20 WASHINGTON PARK 20 WOODLAWN 20 PASHINGTON PARK 20 ENGLEWOOD 20 NEW CITY 20 NEW CITY | Verified Verified Verified Unverified | 2/25/2000 - 10/28/1998 |
| 20-08-221-013-0000 20-15-422-027-0000 20-13-422-007-0000 20-23-212-016-0000 20-23-102-008-0000 20-23-106-043-0000 20-23-108-014-0000 20-23-108-03-0000 20-23-108-03-0000 20-23-106-038-0000 20-13-106-038-0000 20-14-318-015-0000 20-14-317-009-0000 20-16-415-0000 20-16-141-007-0000 20-15-116-001-0000 20-15-116-001-0000 20-15-312-025-0000 20-16-418-004-0000 20-15-122-033-0000 20-15-408-007-0000 20-15-408-007-0000 20-15-410-108-0000 20-15-410-108-0000 20-15-410-108-0000 20-15-410-108-0000 20-15-410-108-0000 20-15-410-108-0000 20-16-419-004-0000 20-16-419-004-0000 20-16-110-008-0000 20-16-114-021-0000 20-08-124-002-0000 20-09-111-007-0000 20-09-111-007-0000 20-09-111-007-0000 20-09-111-007-0000 20-09-111-007-0000 | 825 W 50TH PL 700 E 63RD ST 1403 E 65TH PL 6447 S KIMBARK AVE 6441 S COTTAGE GROVE AVE 6328 S GREENWOOD AVE 6328 S GREENWOOD AVE 6328 S GREENWOOD AVE 6315 S DRXELA AVE 833 E 63RD ST 6300 S GREENWOOD AVE 1154 E 63RD ST 6300 S GREENWOOD AVE 6236 S KIMBARK AVE 6066 S STATE ST 6107 S STEWART AVE 5701 S INDIANA AVE 5624 S EMERALD AVE 5845 S HALSTED ST 6255 S STATE ST 325 W 61ST ST 6145 S PRINCETON AVE 5801 S INDIANA AVE 6041 S EBERHART AVE 6048 S ST LAWRENCE AVE 6049 S ST LAWRENCE AVE 5930 S LAFAYETTE AVE 349 W 60TH PL 326 W 58TH ST 6130 S EVANS AVE 5525 S HALSTED ST 5751 S UNION AVE 5003 S ASHLAND AVE 4947 S HALSTED ST 5751 S UNION AVE 5003 S ASHLAND AVE 4947 S HALSTED ST 752 W 507P PL 5121 S ELIZABETH ST | Owned by City | | RS-3 B3-3 RM-5 RS-2 B3-2 RT-4 PD 723 B1-3 B3-3 PD 723 PD 723 PD 723 RM-5 C1-2 RS-3 RM-5 RS-3 RM-5 RS-3 RM-5 RM-5 RM-5 RM-5 RM-5 RS-3 RM-5 RM-5 RS-3 RM-5 RM-5 RM-5 RM-5 RM-5 RM-5 RM-5 RM-5 | 20 NEW CITY 20 WOODLAWN 20 WASHINGTON PARK 20 ENGLEWOOD 20 WOODLAWN 20 WOODLAWN 20 WOODLAWN 20 WOODLAWN 20 WOODLAWN 20 FINGLEWOOD 20 ENGLEWOOD 20 ENGLEW | Verified Verified Verified Unverified | 2/25/2000 - 10/28/1998 |
| 20-08-221-013-0000 20-15-422-027-0000 20-15-422-027-0000 20-23-212-016-0000 20-23-102-008-0000 20-23-102-008-0000 20-23-108-014-0000 20-23-104-003-0000 20-23-104-003-0000 20-23-104-038-0000 20-14-110-038-0000 20-14-117-009-0000 20-14-412-020-0000 20-16-415-004-0000 20-15-116-001-0000 20-16-120-009-0000 20-16-120-009-0000 20-16-120-009-0000 20-15-120-033-0000 20-15-120-033-0000 20-15-141-038-0000 20-15-404-032-0000 20-15-404-032-0000 20-15-414-032-0000 20-15-414-032-0000 20-15-414-032-0000 20-15-414-032-0000 20-15-414-032-0000 20-15-414-032-0000 20-16-418-004-0000 20-16-418-004-0000 20-16-418-004-0000 20-16-418-004-0000 20-16-418-004-0000 20-16-418-004-0000 20-16-418-004-0000 20-16-418-004-0000 20-16-418-004-0000 20-16-418-004-0000 20-16-418-004-0000 20-16-114-021-0000 20-08-114-007-0000 20-09-111-007-0000 20-08-307-011-0000 20-08-307-011-0000 | 825 W 50TH PL 700 E 63RD ST 1403 E 65TH PL 6447 S KIMBARK AVE 6441 S COTTAGE GROVE AVE 6328 S GREENWOOD AVE 6328 S GREENWOOD AVE 6328 S GREENWOOD AVE 6315 S DREXEL AVE 835 E 63RD ST 6300 S GREENWOOD AVE 1154 E 63RD ST 6239 S GREENWOOD AVE 1154 E 63RD ST 6239 S GREENWOOD AVE 154 E 63RD ST 6239 S GREENWOOD AVE 6236 S KIMBARK AVE 6066 S STATE ST 6107 S STEWART AVE 5701 S INDIANA AVE 5624 S EMRALD AVE 5845 S HALSTED ST 6255 S STATE ST 325 W 61ST ST 6145 S PRINCETON AVE 5801 S INDIANA AVE 6041 S EBERHART AVE 6048 S ST LAWRENCE AVE 6048 S ST LAWRENCE AVE 6048 S ST LAWRENCE AVE 6049 S GOTOP PL 326 W 58TH ST 6130 S EVANS AVE 5525 S HALSTED ST 5751 S UNION AVE 6003 S CHANDPLAIN AVE 6159 S RHODES AVE 5930 S LAFAVETTE AVE 349 W 60TH PL 326 W 58TH ST 6130 S EVANS AVE 5525 S HALSTED ST 5751 S UNION AVE 6003 S CHAND AVE 4947 S HALSTED ST 742 W 50TH PL 5121 S ELIZABETH ST | Owned by City | | RS-3 B3-3 RM-5 RS-2 B3-2 RT-4 PD 723 B1-3 B3-3 PD 723 PD 723 RM-5 C1-2 RS-3 RM-5 C1-2 RS-3 RM-5 RM-5 RM-5 RM-5 RM-5 RM-5 RM-5 RM-5 | 20 NEW CITY 20 WOODLAWN 20 WASHINGTON PARK 20 ENGLEWOOD 20 WASHINGTON PARK 20 WOODLAWN 20 ENGLEWOOD 20 NEW CITY | Verified Verified Verified Unverified | 2/25/2000 - 10/28/1998 |
| 20-08-221-013-0000 20-15-422-027-0000 20-13-220-003-0000 20-23-212-016-0000 20-23-102-008-0000 20-23-102-008-0000 20-23-108-014-0000 20-23-104-003-0000 20-23-104-003-0000 20-23-106-038-0000 20-14-318-015-0000 20-14-318-015-0000 20-14-317-009-0000 20-16-415-004-0000 20-15-116-001-0000 20-15-116-001-0000 20-15-312-025-0000 20-16-312-025-0000 20-16-312-03-0000 20-15-312-03-0000 20-15-312-03-0000 20-15-312-03-0000 20-15-404-032-0000 20-15-404-032-0000 20-15-404-032-0000 20-15-414-026-0000 20-15-414-026-0000 20-15-414-026-0000 20-15-414-026-0000 20-15-414-026-0000 20-16-100-008-0000 20-15-114-021-0000 20-16-110-0000 20-16-110-0000 20-16-110-0000 20-16-110-00000 20-16-110-00000 20-16-110-00000 20-16-110-00000 20-16-110-00000 20-09-111-007-00000 20-09-111-007-00000 20-08-307-011-00000 20-08-307-011-00000 20-08-307-011-00000 20-08-307-011-00000 20-08-307-011-00000 20-08-307-011-00000 20-08-307-011-00000 | 825 W 50TH PL 700 E 63RD ST 1403 E 65TH PL 6447 S KIMBARK AVE 6441 S COTTAGE GROVE AVE 6328 S GREENWOOD AVE 6328 S GREENWOOD AVE 6328 S GREENWOOD AVE 6315 S DREXEL AVE 833 E 63RD ST 6300 S GREENWOOD AVE 1154 E 63RD ST 6300 S GREENWOOD AVE 6239 S KIMBARK AVE 6066 S STATE ST 6107 S STEWART AVE 5701 S INDIANA AVE 5624 S EMBRALD AVE 5845 S HALSTED ST 6255 S STATE ST 325 W 61ST ST 6145 S PRINCETON AVE 5801 S INDIANA AVE 6041 S EBERHART AVE 6048 S ST LAWRENCE AVE 6048 S ST LAWRENCE AVE 6045 S CHAMPLAIN AVE 6159 S RHODES AVE 5390 S LAFAYETTE AVE 349 W 60TH PL 326 W 58TH ST 6130 S EVANS AVE 5525 S HALSTED ST 5751 S UNION AVE 5033 S ASHLAND AVE 4947 S HALSTED ST 742 W 50TH PL 5121 S ELIZABETH ST 5123 S ELIZABETH ST 5123 S ELIZABETH ST 5123 S ELIZABETH ST | Owned by City | | RS-3 B3-3 RM-5 RS-2 B3-2 RT-4 PD 723 B1-3 B3-3 PD 723 RM-5 C1-2 RS-3 RM-5 C1-2 RS-3 RM-5 B3-3 RM-5 B3-3 RM-5 B3-3 RM-5 B3-3 RM-5 B3-3 RM-5 B3-3 RM-5 B3-3 RM-5 B3-3 RM-5 B3-3 RM-5 B3-3 RM-5 B3-3 RM-5 B3-3 RM-5 B3-3 RM-5 B3-3 RM-5 B3-3 RM-5 B3-3 RM-5 B3-3 RM-5 B3-3 RM-5 B3-3 RM-5 B3-3 RM-5 B3-3 RM-5 B3-3 RM-5 B3-3 RM-5 B3-3 RM-5 B3-3 RM-5 B3-3 RM-5 B3-3 RM-5 B3-3 RM-5 B3-3 RM-5 B3-3 RM-5 B3-3 RM-5 B3-3 RM-5 B3-3 RM-5 B3-3 RM-5 B3-3 RM-5 B3-3 RM-5 B3-3 RM-5 B3-3 RM-5 B3-3 RM-5 B3-3 RM-5 B3-3 RM-5 B3-3 RM-5 B3-3 RM-5 B3-3 RM-5 B3-3 RM-5 B3-3 RM-5 B3-3 RM-5 B3-3 RM-5 B3-3 RM-5 B3-3 RM-5 B3-3 RM-5 B3-3 RM-5 B3-3 RM-5 B3-3 RM-5 B3-3 RM-5 RM-5 B3-3 RM-5 RM-5 RM-5 RM-5 RM-5 RM-5 RM-5 RM-5 | 20 NEW CITY 20 WOODLAWN 20 WASHINGTON PARK 20 ENGLEWOOD 20 ENGLEWOOD 20 ENGLEWOOD 20 ENGLEWOOD 20 WASHINGTON PARK 20 ENGLEWOOD 20 WASHINGTON PARK 20 ENGLEWOOD 20 WASHINGTON PARK 20 WOODLAWN 20 ENGLEWOOD 20 NEW CITY | Verified Verified Verified Unverified | 2/25/2000 - 10/28/1998 |
| 20-08-221-013-0000 20-15-422-027-0000 20-13-422-007-0000 20-23-212-016-0000 20-23-102-008-0000 20-23-106-043-0000 20-23-108-014-0000 20-23-108-03-0000 20-23-108-03-0000 20-23-106-038-0000 20-13-106-038-0000 20-14-318-015-0000 20-14-317-009-0000 20-16-415-0000 20-16-141-0000 20-16-141-0000 20-16-115-001-0000 20-15-116-001-0000 20-15-116-001-0000 20-15-116-001-0000 20-15-112-0000 20-16-148-004-0000 20-15-122-033-0000 20-15-408-007-0000 20-15-408-007-0000 20-16-419-001-0000 20-16-419-001-0000 20-16-419-001-0000 20-16-419-001-0000 20-16-419-001-0000 20-16-419-001-0000 20-16-111-001-0000 20-16-111-001-0000 20-16-111-001-0000 20-16-111-001-0000 20-16-111-001-0000 20-16-111-001-0000 20-16-111-001-0000 20-16-111-001-0000 20-09-111-007-0000 20-09-111-007-0000 20-08-307-011-0000 20-08-307-011-0000 20-08-307-011-0000 20-08-307-011-0000 20-08-307-011-0000 20-08-307-011-0000 20-08-307-011-0000 | 825 W 50TH PL 700 E 63RD ST 1403 E 65TH PL 6447 S KIMBARK AVE 6441 S COTTAGE GROVE AVE 6328 S GREENWOOD AVE 6328 S GREENWOOD AVE 6328 S GREENWOOD AVE 6315 S DREXEL AVE 833 E 63RD ST 6300 S GREENWOOD AVE 1154 E 63RD ST 6300 S GREENWOOD AVE 6236 S KIMBARK AVE 6066 S STATE ST 6107 S STEWART AVE 5701 S INDIANA AVE 5624 S EMERALD AVE 5845 S HALSTED ST 6255 S STATE ST 325 W 61ST ST 645 S PRINCETON AVE 5801 S INDIANA AVE 6041 S EBERHART AVE 6041 S EBERHART AVE 6048 S ST LAWRENCE AVE 6048 S ST LAWRENCE AVE 6049 S STATE ST 329 W 60TH PL 326 W 58TH ST 6150 S C HAMPLAIN AVE 6159 S RHODES AVE 5593 G LLAFAYETTE AVE 349 W 60TH PL 326 W 58TH ST 6130 S EVANS AVE 5525 S HALSTED ST 7551 S UNION AVE 5003 S ASHLAND AVE 4947 S HALSTED ST 742 W 50TH PL 5121 S ELIZABETH ST 5123 S ELIZABETH ST 5123 S ELIZABETH ST 5123 S ELIZABETH ST 5121 S ELIZABETH ST 51204 W 52ND ST | Owned by City | | RS-3 B3-3 RM-5 RS-2 B3-2 RT-4 PD 723 B1-3 B3-3 PD 723 PD 723 RM-5 RM-5 RM-5 RM-5 RM-5 RS-3 RM-5 RS-3 RM-5 RM-5 RM-5 RM-5 RM-5 RS-3 RM-5 RS-3 RM-5 RM-5 RM-5 RM-5 RM-5 RM-5 RM-5 RM-5 | 20 NEW CITY 20 WOODLAWN 20 WASHINGTON PARK 20 ENGLEWOOD 20 WOODLAWN 20 WOODLAWN 20 WOODLAWN 20 WOODLAWN 20 WOODLAWN 20 FORGLEWOOD 20 ENGLEWOOD 20 | Verified Verified Verified Unverified | 2/25/2000 - 10/28/1998 |
| 20-08-221-013-0000 20-15-422-027-0000 20-13-220-003-0000 20-23-212-016-0000 20-23-102-008-0000 20-23-106-043-0000 20-23-108-014-0000 20-23-104-003-0000 20-23-104-003-0000 20-23-104-038-0000 20-13-10-038-0000 20-14-11-038-0000 20-14-11-0000 20-14-11-0000 20-16-14-0000 20-16-11-0000 20-16-11-0000 20-16-120-0000 20-16-120-0000 20-16-120-0000 20-16-120-0000 20-16-120-0000 20-16-120-0000 20-16-120-0000 20-16-120-0000 20-16-120-0000 20-16-120-0000 20-16-120-0000 20-16-120-0000 20-16-120-0000 20-16-120-0000 20-15-404-032-0000 20-15-404-032-0000 20-15-414-012-0000 20-16-405-046-0000 20-16-405-046-0000 20-16-405-046-0000 20-16-114-021-0000 20-16-114-021-0000 20-16-114-021-0000 20-16-114-021-0000 20-16-114-021-0000 20-08-307-011-0000 20-08-307-011-0000 20-08-307-013-0000 20-15-110-027-0000 20-08-307-013-0000 20-08-307-013-0000 20-08-307-013-0000 20-08-307-013-0000 20-08-307-013-0000 20-08-307-013-0000 | 825 W 50TH PL 700 E 63RD ST 1403 E 65TH PL 6447 S KIMBARK AVE 6441 S COTTAGE GROVE AVE 6328 S GREENWOOD AVE 6328 S GREENWOOD AVE 6328 S GREENWOOD AVE 6328 S GREENWOOD AVE 154 E 63RD ST 6300 S GREENWOOD AVE 154 E 63RD ST 6239 S GREENWOOD AVE 6236 S KIMBARK AVE 6066 S STATE ST 6107 S STEWART AVE 5701 S INDIANA AVE 5701 S INDIANA AVE 5845 S HALSTED ST 6255 S STATE ST 325 W 61ST ST 6145 S PRINCETON AVE 5801 S INDIANA AVE 6041 S EBERHART AVE 6048 S C TAMPRINCE AVE 6049 W 607H PL 326 W 58TH ST 6130 S EVANS AVE 5525 S HALSTED ST 7571 S UNION AVE 5003 S ASHLAND AVE 4047 S HALSTED ST 742 W 507H PL 5121 S ELIZABETH ST 5123 S ELIZABETH ST 5123 S ELIZABETH ST 5124 S ELIZABETH ST 5124 S ELIZABETH ST | Owned by City | | RS-3 B3-3 RM-5 RS-2 B3-2 RT-4 PD 723 B1-3 B3-3 PD 723 PD 723 RM-5 C1-2 RS-3 RM-5 C1-2 RS-3 RM-5 RM-5 RS-3 RM-5 RS-3 RM-5 RS-3 RM-5 RS-3 RM-5 RS-3 RM-5 RM-5 RS-3 RM-5 RM-5 RS-3 RM-5 RM-5 RM-5 RM-5 RM-5 RM-5 RM-5 RM-5 | 20 NEW CITY 20 WOODLAWN 20 WASHINGTON PARK 20 ENGLEWOOD 20 WASHINGTON PARK 20 WOODLAWN 20 ENGLEWOOD 20 ENG | Verified Verified Verified Unverified | 2/25/2000 - 10/28/1998 |
| 20-08-221-013-0000 20-15-422-027-0000 20-13-422-027-0000 20-23-212-016-0000 20-23-102-008-0000 20-23-102-008-0000 20-23-108-014-0000 20-23-104-003-0000 20-23-104-003-0000 20-23-106-038-0000 20-14-318-015-0000 20-14-318-015-0000 20-14-318-015-0000 20-14-317-009-0000 20-16-415-004-0000 20-15-116-001-0000 20-15-116-001-0000 20-15-312-025-0000 20-16-312-025-0000 20-15-312-025-0000 20-15-418-004-0000 20-15-404-032-0000 20-15-404-032-0000 20-15-404-032-0000 20-15-404-032-0000 20-15-414-026-0000 20-15-414-026-0000 20-15-414-026-0000 20-15-414-026-0000 20-16-100-008-0000 20-15-112-028-0000 20-15-112-028-0000 20-15-313-03-03-03-03-03-03-03-03-03-03-03-03-03 | 825 W 50TH PL 700 E 63RD ST 1403 E 65TH PL 6447 S KIMBARK AVE 6441 S COTTAGE GROVE AVE 6328 S GREENWOOD AVE 6328 S GREENWOOD AVE 6328 S GREENWOOD AVE 6328 S GREENWOOD AVE 6315 S DREXEL AVE 8335 E 63RD ST 6300 S GREENWOOD AVE 1154 E 63RD ST 6300 S GREENWOOD AVE 6239 S KIMBARK AVE 6066 S STATE ST 6107 S STEWART AVE 5701 S INDIANA AVE 5624 S EMBRALD AVE 5845 S HALSTED ST 6255 S STATE ST 325 W 61ST ST 6145 S PRINCETON AVE 5801 S INDIANA AVE 6041 S EBERHART AVE 6048 S ST LAWRENCE AVE 6048 S ST LAWRENCE AVE 6045 S CHAMPLAIN AVE 5325 W 61ST ST 5130 S CHAMPLAIN AVE 5326 W 61ST FS 515 S LINDES AVE 5330 S LAFAYETTE AVE 349 W 60TH PL 326 W 58TH ST 6130 S EVANS AVE 5525 S HALSTED ST 5751 S UNION AVE 5033 S ASHLAND AVE 4947 S HALSTED ST 742 W 50TH PL 5121 S ELIZABETH ST 1224 S ELIZABETH ST 1226 V SAND ST | Owned by City | | RS-3 B3-3 RM-5 RS-2 B3-2 RT-4 PD 723 B1-3 B3-3 PD 723 RM-5 C1-2 RS-3 RM-5 C1-2 RS-3 RM-5 RM-5 B3-3 RM-5 B3-3 RM-5 B3-3 RM-5 B3-3 RM-5 B3-3 RM-5 B3-3 RM-5 B3-3 RM-5 B3-3 RM-5 B3-3 RM-5 B3-3 RM-5 B3-3 RM-5 B3-3 RM-5 B3-3 RM-5 B3-3 RM-5 B3-3 RM-5 B3-3 RM-5 RM-5 B3-3 RM-5 B3-3 RM-5 B3-3 RM-5 B3-3 RM-5 B3-3 RM-5 B3-3 RM-5 B3-3 RM-5 B3-3 RM-5 B3-3 RM-5 B3-3 RM-5 B3-3 RM-5 B3-3 RM-5 B3-3 RM-5 B3-3 RM-5 B3-3 RM-5 B3-3 RM-5 B3-3 RM-5 B3-3 RM-5 B3-3 RM-5 B3-3 RM-5 B3-3 RM-5 B3-3 RM-5 B3-3 RM-5 B3-3 RM-5 RM-5 RM-5 RM-5 RM-5 RM-5 RM-5 RM-5 | 20 NEW CITY 20 WOODLAWN 20 WASHINGTON PARK 20 ENGLEWOOD 20 ENGLEWOOD 20 ENGLEWOOD 20 ENGLEWOOD 20 WASHINGTON PARK 20 ENGLEWOOD 20 WASHINGTON PARK 20 WOODLAWN 20 ENGLEWOOD 20 ENGLEWOOD 20 ENGLEWOOD 20 ENGLEWOOD 20 ENGLEWOOD 20 NEW CITY | Verified Verified Verified Unverified | 2/25/2000 - 10/28/1998 |
| 20-08-221-013-0000 20-15-422-027-0000 20-13-422-007-0000 20-23-212-016-0000 20-23-102-008-0000 20-23-106-043-0000 20-23-108-014-0000 20-23-108-014-0000 20-23-108-038-0000 20-23-106-038-0000 20-13-106-038-0000 20-14-318-015-0000 20-14-318-015-0000 20-16-418-017-0000 20-16-418-007-0000 20-16-14-007-0000 20-15-116-001-0000 20-15-312-025-0000 20-16-418-007-0000 20-15-122-033-0000 20-15-408-007-0000 20-15-408-007-0000 20-15-410-018-0000 20-15-410-018-0000 20-15-410-018-0000 20-15-410-018-0000 20-16-419-001-0000 20-16-419-001-0000 20-16-419-001-0000 20-16-419-001-0000 20-16-419-001-0000 20-16-111-007-0000 20-16-114-021-0000 20-08-307-011-0000 20-08-307-011-0000 20-08-307-011-0000 20-08-317-038-0000 20-15-310-027-0000 20-08-317-038-0000 20-15-310-027-0000 20-08-317-038-0000 20-15-310-027-0000 20-08-317-038-0000 20-15-110-014-00000 20-15-110-017-00000 20-08-113-038-00000 20-15-110-014-00000 | 825 W 50TH PL 700 E 63RD ST 1403 E 65TH PL 6447 S KIMBARK AVE 6441 S COTTAGE GROVE AVE 6328 S GREENWOOD AVE 6328 S GREENWOOD AVE 6328 S GREENWOOD AVE 6315 S DREXEL AVE 833 E 63RD ST 6300 S GREENWOOD AVE 1154 E 63RD ST 6300 S GREENWOOD AVE 6236 S KIMBARK AVE 6066 S STATE ST 6107 S STEWART AVE 5701 S INDIANA AVE 5624 S EMERALD AVE 5845 S HALSTED ST 6255 S STATE ST 325 W 61ST ST 641 S EMERALD AVE 5801 S INDIANA AVE 6041 S EMERALD AVE 5801 S S TATE ST 325 W 61ST ST 6145 S PRINCETON AVE 5801 S INDIANA AVE 6041 S EBERHART AVE 6048 S ST LAWRENCE AVE 6048 S ST LAWRENCE AVE 6048 S ST LAWRENCE AVE 6049 S ST LAWRENCE AVE 5930 S LAFAYETTE AVE 349 W 60TH PL 326 W 58TH ST 6130 S EVANS AVE 5525 S HALSTED ST 5751 S UNION AVE 5003 S ASHLAND AVE 4947 S HALSTED ST 124 S HALSTED ST 124 S W 50TH PL 5121 S ELIZABETH ST 5123 S ELIZABETH ST 5123 S ELIZABETH ST 5124 S STALS ST 5004 OS CALUMET AVE 4830 S THROOP ST 5520 S WABASH AVE | Owned by City | | RS-3 B3-3 RM-5 RS-2 B3-2 RT-4 PD 723 B1-3 B3-3 PD 723 PD 723 RM-5 RM-5 RM-5 RM-5 RM-5 RS-3 RM-5 RS-3 RM-5 RM-5 RM-5 RM-5 RM-5 RS-3 RM-5 RS-3 RM-5 RM-5 RM-5 RM-5 RM-5 RM-5 RM-5 RM-5 | 20 NEW CITY 20 WOODLAWN 20 WASHINGTON PARK 20 ENGLEWOOD 20 WASHINGTON PARK 20 ENGLEWOOD 20 ENGLEWOOD 20 ENGLEWOOD 20 WASHINGTON PARK 20 ENGLEWOOD 20 WOODLAWN 20 WOODLAWN 20 WOODLAWN 20 WOODLAWN 20 WOODLAWN 20 FINGLEWOOD 20 ENGLEWOOD 20 ENGLE | Verified Verified Verified Unverified | 2/25/2000 - 10/28/1998 |
| 20-08-221-013-0000 20-15-422-027-0000 20-13-220-003-0000 20-23-212-016-0000 20-23-102-008-0000 20-23-106-043-0000 20-23-108-014-0000 20-23-108-014-0000 20-23-108-014-0000 20-23-106-038-0000 20-13-10-039-0000 20-14-117-009-0000 20-14-412-020-0000 20-16-415-004-0000 20-16-415-004-0000 20-16-120-009-0000 20-16-120-009-0000 20-16-120-009-0000 20-16-120-009-0000 20-15-12-023-0000 20-15-12-03-0000 20-15-12-03-0000 20-15-12-03-0000 20-15-404-032-0000 20-15-404-032-0000 20-15-414-018-0000 20-15-414-018-0000 20-15-414-018-0000 20-16-405-046-0000 20-16-405-046-0000 20-16-405-046-0000 20-16-405-046-0000 20-16-405-046-0000 20-16-405-046-0000 20-16-405-046-0000 20-16-405-046-0000 20-16-405-046-0000 20-16-109-011-0000 20-16-114-021-0000 20-08-307-011-0000 20-08-307-011-0000 20-08-307-011-0000 20-08-307-011-0000 20-08-307-011-0000 20-08-307-011-0000 20-08-307-011-0000 20-15-100-0118-0000 20-15-100-0118-0000 20-15-100-0118-0000 20-15-100-0118-0000 20-15-100-0118-0000 20-15-100-0118-0000 20-15-100-0118-0000 20-15-100-0118-0000 | 825 W 50TH PL 700 E 63RD ST 1403 E 65TH PL 6447 S KIMBARK AVE 6441 S COTTAGE GROVE AVE 6328 S GREENWOOD AVE 6328 S GREENWOOD AVE 6328 S GREENWOOD AVE 6328 S GREENWOOD AVE 1531 S DREXEL AVE 835 E 63RD ST 6300 S GREENWOOD AVE 154 E 63RD ST 6239 S GREENWOOD AVE 154 E 63RD ST 6239 S GREENWOOD AVE 154 E 63RD ST 6239 S GREENWOOD AVE 6236 S KIMBARK AVE 6066 S STATE ST 6107 S STEWART AVE 5701 S INDIANA AVE 5624 S EMRABLO AVE 5845 S HALSTED ST 6255 S STATE ST 325 W 61ST ST 6145 S PRINCETON AVE 5801 S INDIANA AVE 6041 S EBERHART AVE 6048 S ST LAWRENCE AVE 6048 S C LAWRENCE AVE 6048 S C LAWRENCE AVE 6048 S ST LAWRENCE AVE 6049 W 607H PL 326 W 58TH ST 6130 S EVANS AVE 5525 S HALSTED ST 7751 S UNION AVE 5003 S ASHLAND AVE 6049 S FITS ST 1204 W 52TD ST 1224 S ELIZABETH ST 1225 S LIZABETH ST 1226 W SZND ST 6040 S CALUMET AVE 6880 S THROOP ST 5520 S WABASH AVE 5538 S WABASH AVE 5538 S WABASH AVE 5538 S WABASH AVE | Owned by City | | RS-3 B3-3 RM-5 RS-2 B3-2 RT-4 PD 723 B1-3 B3-3 PD 723 PD 723 RM-5 C1-2 RS-3 RM-5 C1-2 RS-3 RM-5 RM-5 RM-5 RS-3 RM-5 RM-5 RS-3 RM-5 RS-3 RM-5 RM-5 RM-5 RM-5 RM-5 RM-5 RM-5 RM-5 | 20 NEW CITY 20 WOODLAWN 20 WASHINGTON PARK 20 ENGLEWOOD 20 ENGLEWOOD 20 ENGLEWOOD 20 ENGLEWOOD 20 ENGLEWOOD 20 ENGLEWOOD 20 WASHINGTON PARK 20 WOODLAWN 20 ENGLEWOOD 2 | Verified Verified Verified Unverified | 2/25/2000 - 10/28/1998 |
| 20-08-221-013-0000 20-15-422-027-0000 20-13-422-007-0000 20-23-212-016-0000 20-23-102-008-0000 20-23-106-043-0000 20-23-108-014-0000 20-23-108-014-0000 20-23-108-038-0000 20-23-106-038-0000 20-13-106-038-0000 20-14-318-015-0000 20-14-318-015-0000 20-16-418-017-0000 20-16-418-007-0000 20-16-14-007-0000 20-15-116-001-0000 20-15-312-025-0000 20-16-418-007-0000 20-15-122-033-0000 20-15-408-007-0000 20-15-408-007-0000 20-15-410-018-0000 20-15-410-018-0000 20-15-410-018-0000 20-15-410-018-0000 20-16-419-001-0000 20-16-419-001-0000 20-16-419-001-0000 20-16-419-001-0000 20-16-419-001-0000 20-16-111-007-0000 20-16-114-021-0000 20-08-307-011-0000 20-08-307-011-0000 20-08-307-011-0000 20-08-317-038-0000 20-15-310-027-0000 20-08-317-038-0000 20-15-310-027-0000 20-08-317-038-0000 20-15-310-027-0000 20-08-317-038-0000 20-15-110-014-00000 20-15-110-017-00000 20-08-113-038-00000 20-15-110-014-00000 | 825 W 50TH PL 700 E 63RD ST 1403 E 65TH PL 6447 S KIMBARK AVE 6441 S COTTAGE GROVE AVE 6328 S GREENWOOD AVE 6328 S GREENWOOD AVE 6328 S GREENWOOD AVE 6328 S GREENWOOD AVE 6315 S DREXEL AVE 8335 E 63RD ST 6300 S GREENWOOD AVE 1154 E 63RD ST 6300 S GREENWOOD AVE 6239 S GREENWOOD AVE 6236 S KIMBARK AVE 6066 S STATE ST 6107 S STEWART AVE 5701 S INDIANA AVE 5624 S EMBRALD AVE 5845 S HALSTED ST 6255 S STATE ST 325 W 61ST ST 6145 S PRINCETON AVE 5801 S INDIANA AVE 6041 S EBERHART AVE 6048 S ST LAWRENCE AVE 6048 S ST LAWRENCE AVE 6048 S ST LAWRENCE AVE 6045 S CHAMPLAIN AVE 6159 S R HODES AVE 5930 S LAFAYETTE AVE 349 W 60TH PL 326 W 58TH ST 6130 S EVANS AVE 5525 S HALSTED ST 5751 S UNION AVE 5033 S ASHLAND AVE 4947 S HALSTED ST 742 W 50TH PL 5121 S ELIZABETH ST 1224 S ELIZABETH ST 1224 S ELIZABETH ST 1224 S SURBASH AVE 5538 S WABASH AVE 5538 S WABASH AVE 5538 S WABASH AVE 5526 S LAFLIN ST | Owned by City | | RS-3 B3-3 RM-5 RS-2 B3-2 RT-4 PD 723 B1-3 B3-3 PD 723 PD 723 RM-5 RM-5 RM-5 RM-5 RM-5 RS-3 RM-5 RS-3 RM-5 RM-5 RM-5 RM-5 RM-5 RS-3 RM-5 RS-3 RM-5 RM-5 RM-5 RM-5 RM-5 RM-5 RM-5 RM-5 | 20 NEW CITY 20 WOODLAWN 20 WASHINGTON PARK 20 ENGLEWOOD 20 ENGLEWOOD 20 ENGLEWOOD 20 ENGLEWOOD 20 WASHINGTON PARK 20 ENGLEWOOD 20 WASHINGTON PARK 20 ENGLEWOOD 20 WASHINGTON PARK 20 WOODLAWN 20 ENGLEWOOD 20 NEW CITY 20 WASHINGTON PARK | Verified Verified Verified Unverified | 2/25/2000 - 10/28/1998 |
| 20-08-221-013-0000 20-15-422-027-0000 20-13-220-003-0000 20-23-102-008-0000 20-23-102-008-0000 20-23-104-003-0000 20-23-104-003-0000 20-23-104-003-0000 20-23-104-003-0000 20-23-104-003-0000 20-14-138-015-0000 20-14-138-015-0000 20-14-137-009-0000 20-14-1412-020-0000 20-16-141-004-0000 20-15-116-001-0000 20-15-116-001-0000 20-15-116-001-0000 20-15-122-033-0000 20-15-122-033-0000 20-15-122-033-0000 20-15-1404-032-0000 20-15-404-032-0000 20-15-404-032-0000 20-15-404-032-0000 20-15-404-032-0000 20-15-414-026-0000 20-15-414-026-0000 20-15-414-026-0000 20-15-141-018-0000 20-15-141-018-0000 20-15-141-018-0000 20-15-141-018-0000 20-15-141-018-0000 20-15-141-018-0000 20-15-141-018-0000 20-15-141-018-0000 20-08-307-011-0000 20-08-307-011-0000 20-08-307-011-0000 20-08-307-013-0000 20-15-100-014-0000 20-15-100-018-0000 20-15-100-018-0000 20-15-100-018-0000 20-15-100-018-0000 20-15-100-018-0000 20-15-100-018-0000 20-15-100-018-0000 20-15-100-018-0000 20-15-100-018-0000 20-15-100-018-0000 20-15-100-018-0000 20-15-30-039-0000 20-08-309-041-0000 | 825 W 50TH PL 700 E 63RD ST 1403 E 65TH PL 6447 S KIMBARK AVE 6441 S COTTAGE GROVE AVE 6328 S GREENWOOD AVE 6328 S GREENWOOD AVE 6328 S GREENWOOD AVE 6328 S GREENWOOD AVE 1531 S DREXEL AVE 835 E 63RD ST 6300 S GREENWOOD AVE 154 E 63RD ST 6239 S GREENWOOD AVE 154 E 63RD ST 6239 S GREENWOOD AVE 154 E 63RD ST 6239 S GREENWOOD AVE 6236 S KIMBARK AVE 6066 S STATE ST 6107 S STEWART AVE 5701 S INDIANA AVE 5624 S EMRABLO AVE 5845 S HALSTED ST 6255 S STATE ST 325 W 61ST ST 6145 S PRINCETON AVE 5801 S INDIANA AVE 6041 S EBERHART AVE 6048 S ST LAWRENCE AVE 6048 S C LAWRENCE AVE 6048 S C LAWRENCE AVE 6048 S ST LAWRENCE AVE 6049 W 607H PL 326 W 58TH ST 6130 S EVANS AVE 5525 S HALSTED ST 7751 S UNION AVE 5003 S ASHLAND AVE 6049 S FITS ST 1204 W 52TD ST 1224 S ELIZABETH ST 1225 S LIZABETH ST 1226 W SZND ST 6040 S CALUMET AVE 6880 S THROOP ST 5520 S WABASH AVE 5538 S WABASH AVE 5538 S WABASH AVE 5538 S WABASH AVE | Owned by City | | RS-3 B3-3 RM-5 RS-2 B3-2 RT-4 PD 723 B1-3 B3-3 PD 723 RM-5 C1-2 RS-3 RM-5 C1-2 RS-3 RM-5 B3-3 RM-5 B3-1 RM-5 RM-5 RM-5 RM-5 RM-5 RM-5 RM-5 RM-5 | 20 NEW CITY 20 WOODLAWN 20 WASHINGTON PARK 20 ENGLEWOOD 20 ENGLEWOOD 20 ENGLEWOOD 20 ENGLEWOOD 20 ENGLEWOOD 20 ENGLEWOOD 20 WASHINGTON PARK 20 WOODLAWN 20 ENGLEWOOD 2 | Verified Verified Verified Unverified | 2/25/2000 - 10/28/1998 |
| 20-08-221-013-0000 20-15-422-027-0000 20-15-422-027-0000 20-23-212-016-0000 20-23-102-008-0000 20-23-104-003-0000 20-23-108-014-0000 20-23-104-003-0000 20-23-104-003-0000 20-23-104-003-0000 20-23-104-003-0000 20-13-104-03-0000 20-14-317-009-0000 20-14-317-009-0000 20-16-415-004-0000 20-16-415-004-0000 20-16-116-0059-0000 20-16-120-009-0000 20-16-120-009-0000 20-16-120-009-0000 20-16-418-004-0000 20-16-418-004-0000 20-16-418-004-0000 20-15-404-003-0000 20-15-404-003-0000 20-15-404-003-0000 20-15-411-018-0000 20-16-405-046-0000 20-16-405-046-0000 20-16-409-004-0000 20-16-414-021-0000 20-16-114-021-0000 20-16-114-021-0000 20-16-114-021-0000 20-16-114-021-0000 20-16-114-021-0000 20-08-307-011-0000 20-08-307-011-0000 20-08-307-011-0000 20-08-307-011-0000 20-08-307-011-0000 20-08-307-011-0000 20-08-307-011-0000 20-08-307-011-0000 20-08-307-013-0000 20-08-309-041-0000 20-08-309-041-0000 20-08-309-041-0000 20-08-309-041-0000 20-08-309-041-0000 20-08-309-041-0000 20-08-309-041-0000 20-08-309-041-0000 20-08-309-041-0000 20-08-309-041-0000 | 825 W 50TH PL 700 E 63RD ST 1403 E 65TH PL 6447 S KIMBARK AVE 6441 S COTTAGE GROVE AVE 6328 S GREENWOOD AVE 6328 S GREENWOOD AVE 6328 S GREENWOOD AVE 6315 S DREXEL AVE 8335 E 63RD ST 6300 S GREENWOOD AVE 1154 E 63RD ST 6300 S GREENWOOD AVE 6236 S KIMBARK AVE 6066 S STATE ST 6107 S STEWART AVE 5701 S INDIANA AVE 5624 S EMERALD AVE 5845 S HALSTED ST 6255 S STATE ST 325 W 61ST ST 6145 S PRINCETON AVE 5801 S INDIANA AVE 6041 S EBERHART AVE 6048 S ST LAWRENCE AVE 6048 S ST LAWRENCE AVE 6048 S ST LAWRENCE AVE 6049 S ST LAWRENCE AVE 5930 S LAFAYETTE AVE 349 W 60TH PL 326 W 58TH ST 6130 S EVANS AVE 5525 S HALSTED ST 5751 S UNION AVE 5003 S ASHLAND AVE 4947 S HALSTED ST 742 W 50TH PL 5121 S ELIZABETH ST 5123 S ELIZABETH ST 5123 S ELIZABETH ST 5124 S ELIZABETH ST 5125 S UNION FALLOW 5525 S TAREST 5520 S WABASH AVE 5526 S LARASH AVE | Owned by City | | RS-3 B3-3 RM-5 RS-2 B3-2 RT-4 PD 723 B1-3 B3-3 PD 723 PD 723 RM-5 RM-5 RM-5 RM-5 RM-5 RM-5 RM-5 RM-5 | 20 NEW CITY 20 WOODLAWN 20 WASHINGTON PARK 20 ENGLEWOOD 20 WASHINGTON PARK 20 ENGLEWOOD 20 ENGLEWOOD 20 ENGLEWOOD 20 WASHINGTON PARK 20 ENGLEWOOD 20 WOODLAWN 20 WOODLAWN 20 WOODLAWN 20 WOODLAWN 20 FORGLEWOOD 20 ENGLEWOOD 20 ENGL | Verified Verified Verified Unverified | 2/25/2000 - 10/28/1998 |
| 20-08-221-013-0000 20-15-422-027-0000 20-23-212-016-0000 20-23-102-008-0000 20-23-102-008-0000 20-23-104-004-0000 20-23-108-014-0000 20-23-104-003-0000 20-23-104-003-0000 20-23-106-038-0000 20-13-10-039-0000 20-14-117-009-0000 20-14-412-020-0000 20-16-415-004-0000 20-15-116-001-0000 20-15-116-001-0000 20-15-116-001-0000 20-15-12-025-0000 20-16-120-009-0000 20-15-312-025-0000 20-16-418-004-0000 20-15-120-031-0000 20-15-1404-032-0000 20-15-404-032-0000 20-15-404-032-0000 20-15-414-026-0000 20-15-414-026-0000 20-15-414-026-0000 20-16-418-004-0000 20-16-114-021-0000 20-16-114-021-0000 20-16-114-021-0000 20-16-114-021-0000 20-16-114-021-0000 20-16-114-021-0000 20-16-114-021-0000 20-16-114-021-0000 20-09-111-007-0000 20-08-307-011-0000 20-08-307-011-0000 20-08-307-011-0000 20-08-307-011-0000 20-08-307-011-0000 20-08-307-011-0000 20-08-307-011-0000 20-08-307-011-0000 20-08-307-011-0000 20-08-307-011-0000 20-08-307-011-0000 20-08-309-041-0000 20-08-309-041-0000 20-08-309-041-00000 20-08-309-041-00000 20-08-309-041-00000 20-08-309-041-00000 20-08-309-041-00000 20-08-309-041-00000 20-08-419-010-00000 20-08-419-010-00000 20-08-419-010-00000 | 825 W 50TH PL 700 E 63RD ST 1403 E 65TH PL 6447 S KIMBARK AVE 6441 S COTTAGE GROVE AVE 6328 S GREENWOOD AVE 6328 S GREENWOOD AVE 6328 S GREENWOOD AVE 6328 S GREENWOOD AVE 1531 S DREXEL AVE 835 E 63RD ST 6300 S GREENWOOD AVE 154 E 63RD ST 6239 S GREENWOOD AVE 154 E 63RD ST 6239 S GREENWOOD AVE 154 E 63RD ST 6239 S GREENWOOD AVE 6236 S KIMBARK AVE 6066 S STATE ST 6107 S STEWART AVE 5701 S INDIANA AVE 5624 S EMRAELD AVE 5845 S HALSTED ST 6255 S STATE ST 325 W 61ST ST 5145 S PRINCETON AVE 5801 S INDIANA AVE 6041 S EBERHART AVE 6048 S ST LAWRENCE AVE 6041 S EBERHART AVE 6041 S EBERHART AVE 6048 S ST LAWRENCE AVE 6045 S CHAMPLAIN AVE 6159 S RHODES AVE 5930 S LAFAVETTE AVE 349 W 60TH PL 326 W 58TH ST 6130 S EVANS AVE 5525 S HALSTED ST 5751 S UNION AVE 5003 S ASHLAND AVE 4047 S HALSTED ST 742 W 50TH PL 5121 S ELIZABETH ST 1224 W 52TH PL 5121 S ELIZABETH ST 1224 W 50TH PL 5121 S ELIZABETH ST 5123 S ELIZABETH ST 5123 S ELIZABETH ST 5124 S WABASH AVE 5538 S WABASH AVE 5546 S LAFLIN ST 5550 S LAFLIN ST 5531 S MORGAN ST 919 W 53RD ST | Owned by City | | RS-3 B3-3 RM-5 RS-2 B3-2 RT-4 PD 723 B1-3 RM-5 RM-5 RM-5 RM-5 RM-5 RM-5 RM-5 RM-5 | 20 NEW CITY 20 WOODLAWN 20 WASHINGTON PARK 20 ENGLEWOOD 20 WASHINGTON PARK 20 ENGLEWOOD 20 ENGLEWOOD 20 ENGLEWOOD 20 WASHINGTON PARK 20 ENGLEWOOD 20 WASHINGTON PARK 20 WOODLAWN 20 ENGLEWOOD 20 WOODLAWN 20 ENGLEWOOD 20 ENGLEWOOD 20 ENGLEWOOD 20 ENGLEWOOD 20 NEW CITY | Verified Verified Verified Unverified | 2/25/2000 - 10/28/1998 |
| 20-08-221-013-0000 20-15-422-027-0000 20-13-212-016-0000 20-23-102-008-0000 20-23-102-008-0000 20-23-104-004-0000 20-23-108-014-0000 20-23-104-038-0000 20-23-104-038-0000 20-23-106-038-0000 20-13-106-038-0000 20-14-117-009-0000 20-14-117-009-0000 20-16-415-004-0000 20-16-415-004-0000 20-16-110-009-0000 20-16-120-009-0000 20-16-120-009-0000 20-16-120-009-0000 20-16-120-009-0000 20-16-120-009-0000 20-16-120-009-0000 20-16-1418-004-0000 20-16-1418-004-0000 20-16-405-046-0000 20-16-405-046-0000 20-16-405-046-0000 20-16-409-004-0000 20-16-409-004-0000 20-16-114-021-0000 20-16-114-021-0000 20-16-114-021-0000 20-16-114-031-0000 20-16-114-031-0000 20-16-114-031-0000 20-16-114-031-0000 20-16-114-031-0000 20-16-114-031-0000 20-16-310-031-0000 20-16-310-031-0000 20-08-307-031-00000 20-08-307-031-00000 20-08-307-031-00000 20-08-307-031-00000 20-08-307-031-00000 20-08-307-031-00000 20-08-307-031-00000 20-08-307-031-00000 20-08-309-039-00000 20-08-309-039-00000 20-08-309-039-00000 20-08-309-039-00000 20-08-3128-014-00000 20-08-128-014-00000 20-08-128-014-00000 20-08-128-014-00000 20-08-128-014-00000 20-08-128-014-00000 20-08-128-014-00000 20-08-128-014-00000 | 825 W 50TH PL 700 E 63RD ST 1403 E 65TH PL 6447 S KIMBARK AVE 6441 S COTTAGE GROVE AVE 6328 S GREENWOOD AVE 6328 S GREENWOOD AVE 6328 S GREENWOOD AVE 6328 S GREENWOOD AVE 6315 S DREXEL AVE 8335 E 63RD ST 6300 S GREENWOOD AVE 1154 E 63RD ST 6300 S GREENWOOD AVE 1154 E 63RD ST 6239 S GREENWOOD AVE 6236 S KIMBARK AVE 6066 S STATE ST 6107 S STEWART AVE 5701 S INDIANA AVE 5624 S EMBRALD AVE 5845 S HALSTED ST 6255 S STATE ST 325 W 61ST ST 6145 S PRINCETON AVE 5801 S INDIANA AVE 6048 S ST LAWRENCE AVE 6048 S ST LAWRENCE AVE 6041 S EBERHART AVE 6048 S ST LAWRENCE AVE 6045 S CHAMPLAIN AVE 6159 S RHODES AVE 5930 S LAFAVETTE AVE 349 W 60TH PL 326 W 58TH ST 6130 S EVANS AVE 5525 S HALSTED ST 742 W 50TH PL 5121 S ELIZABETH ST 1204 W 52ND ST 5520 S WABASH AVE 5538 S LOOMIS BLVD | Owned by City | | RS-3 B3-3 RM-5 RS-2 B3-2 RT-4 PD 723 B1-3 PD 723 PD 723 RM-5 RM-5 RM-5 RM-5 RM-5 RM-5 RM-5 RM-5 | 20 NEW CITY 20 WOODLAWN 20 WASHINGTON PARK 20 ENGLEWOOD 20 WASHINGTON PARK 20 WOODLAWN 20 ENGLEWOOD 20 E | Verified Verified Verified Verified Unverified | 2/25/2000 - 10/28/1998 |
| 20-08-221-013-0000 20-15-422-027-0000 20-13-220-003-0000 20-23-102-008-0000 20-23-102-008-0000 20-23-106-043-0000 20-23-104-003-0000 20-23-104-003-0000 20-23-104-039-0000 20-23-106-038-0000 20-14-318-015-0000 20-14-318-015-0000 20-14-318-015-0000 20-14-317-009-0000 20-16-415-004-0000 20-15-116-001-0000 20-15-116-001-0000 20-15-116-001-0000 20-15-312-025-0000 20-16-120-009-0000 20-15-122-033-0000 20-15-404-0020 20-15-404-0000 20-15-404-0000 20-15-404-0000 20-15-404-0000 20-15-404-0000 20-15-404-0000 20-15-405-0000 20-15-405-0000 20-15-405-0000 20-15-100-008-0000 20-15-110-0008-0000 20-15-110-0008-0000 20-15-110-0008-0000 20-15-110-0008-0000 20-15-110-0008-00000 20-15-100-008-00000 20-15-100-008-00000 20-08-124-002-0000 20-08-137-011-00000 20-08-307-011-00000 20-08-307-011-00000 20-08-307-013-00000 20-08-309-0010-00000 20-08-309-0010-00000 20-08-309-0010-00000 20-08-309-0010-00000 20-08-309-0010-00000 20-08-309-0010-00000 20-08-309-0010-00000 20-08-119-005-00000 20-08-119-005-00000 20-08-119-005-00000 20-08-128-011-00000 20-08-128-011-00000 20-08-128-011-00000 20-08-128-011-00000 20-08-128-011-00000 20-08-128-011-00000 20-08-128-011-00000 20-08-128-011-00000 20-08-128-011-00000 20-08-128-011-00000000 20-08-128-011-00000000000000000000000000 | 825 W 50TH PL 700 E 63RD ST 1403 E 65TH PL 6447 S KIMBARK AVE 6441 S COTTAGE GROVE AVE 6328 S GREENWOOD AVE 6328 S GREENWOOD AVE 6328 S GREENWOOD AVE 6328 S GREENWOOD AVE 6315 S DREXEL AVE 8335 E 63RD ST 6300 S GREENWOOD AVE 1154 E 63RD ST 6300 S GREENWOOD AVE 6236 S GREENWOOD AVE 6236 S KIMBARK AVE 6066 S STATE ST 6107 S STEWART AVE 5701 S INDIANA AVE 5624 S EMERALD AVE 5845 S HALSTED ST 6255 S STATE ST 325 W 61ST ST 6145 S PRINCETON AVE 5801 S INDIANA AVE 6048 S ST LAWRENCE AVE 6041 S EBERHART AVE 6048 S ST LAWRENCE AVE 6045 S CHAMPLAIN AVE 5390 S LAFAYETTE AVE 349 W 60TH PL 326 W 58TH ST 6130 S EVANS AVE 5525 S HALSTED ST 5751 S UNION AVE 5003 S ASHLAND AVE 4947 S HALSTED ST 1224 W 50TH PL 5121 S ELIZABETH ST 5123 S LIZABETH ST 5123 S LAFANS AVE 5528 S WABASH AVE 5528 S WABASH AVE 5528 S LAFLIN ST 5311 S MORGAN ST 919 W 53RD ST 5039 S LOOMIS BLVD | Owned by City | | RS-3 B3-3 RM-5 RS-2 B3-2 RT-4 PD 723 B1-3 B1-3 B3-3 PD 723 RM-5 C1-2 RS-3 RM-5 C1-2 C1-2 RS-3 RM-5 B2-1 RM-5 RM-5 B2-1 RM-5 RS-3 RM-5 B2-1 RM-5 B3-2 C1-2 RS-3 RM-5 RS-3 RS-3 RM-5 RS-3 RS-3 RS-3 RS-3 RT-4 RT-4 RT-4 RT-4 RT-4 RT-4 RT-4 RT-4 | 20 NEW CITY 20 WOODLAWN 20 WASHINGTON PARK 20 ENGLEWOOD 20 WASHINGTON PARK 20 ENGLEWOOD 20 ENGLEWOOD 20 ENGLEWOOD 20 ENGLEWOOD 20 WASHINGTON PARK 20 ENGLEWOOD 20 WOODLAWN 20 WOODLAWN 20 WOODLAWN 20 WOODLAWN 20 WOODLAWN 20 WOODLAWN 20 ENGLEWOOD 20 ENGLEWO | Verified Verified Verified Unverified | 2/25/2000 - 10/28/1998 |
| 20-08-221-013-0000 20-15-422-027-0000 20-13-212-016-0000 20-23-102-008-0000 20-23-102-008-0000 20-23-104-004-0000 20-23-108-014-0000 20-23-104-038-0000 20-23-104-038-0000 20-23-106-038-0000 20-13-106-038-0000 20-14-117-009-0000 20-14-117-009-0000 20-16-415-004-0000 20-16-415-004-0000 20-16-110-009-0000 20-16-120-009-0000 20-16-120-009-0000 20-16-120-009-0000 20-16-120-009-0000 20-16-120-009-0000 20-16-120-009-0000 20-16-1418-004-0000 20-16-1418-004-0000 20-16-405-046-0000 20-16-405-046-0000 20-16-405-046-0000 20-16-409-004-0000 20-16-409-004-0000 20-16-114-021-0000 20-16-114-021-0000 20-16-114-021-0000 20-16-114-031-0000 20-16-114-031-0000 20-16-114-031-0000 20-16-114-031-0000 20-16-114-031-0000 20-16-114-031-0000 20-16-310-031-0000 20-16-310-031-0000 20-08-307-031-00000 20-08-307-031-00000 20-08-307-031-00000 20-08-307-031-00000 20-08-307-031-00000 20-08-307-031-00000 20-08-307-031-00000 20-08-307-031-00000 20-08-309-039-00000 20-08-309-039-00000 20-08-309-039-00000 20-08-309-039-00000 20-08-3128-014-00000 20-08-128-014-00000 20-08-128-014-00000 20-08-128-014-00000 20-08-128-014-00000 20-08-128-014-00000 20-08-128-014-00000 20-08-128-014-00000 | 825 W 50TH PL 700 E 63RD ST 1403 E 65TH PL 6447 S KIMBARK AVE 6441 S COTTAGE GROVE AVE 6328 S GREENWOOD AVE 6328 S GREENWOOD AVE 6328 S GREENWOOD AVE 6328 S GREENWOOD AVE 6315 S DREXEL AVE 8335 E 63RD ST 6300 S GREENWOOD AVE 1154 E 63RD ST 6300 S GREENWOOD AVE 1154 E 63RD ST 6239 S GREENWOOD AVE 6236 S KIMBARK AVE 6066 S STATE ST 6107 S STEWART AVE 5701 S INDIANA AVE 5624 S EMBRALD AVE 5845 S HALSTED ST 6255 S STATE ST 325 W 61ST ST 6145 S PRINCETON AVE 5801 S INDIANA AVE 6048 S ST LAWRENCE AVE 6048 S ST LAWRENCE AVE 6041 S EBERHART AVE 6048 S ST LAWRENCE AVE 6045 S CHAMPLAIN AVE 6159 S RHODES AVE 5930 S LAFAVETTE AVE 349 W 60TH PL 326 W 58TH ST 6130 S EVANS AVE 5525 S HALSTED ST 742 W 50TH PL 5121 S ELIZABETH ST 1204 W 52ND ST 5520 S WABASH AVE 5538 S LOOMIS BLVD | Owned by City | | RS-3 B3-3 RM-5 RS-2 B3-2 RT-4 PD 723 B1-3 PD 723 PD 723 RM-5 RM-5 RM-5 RM-5 RM-5 RM-5 RM-5 RM-5 | 20 NEW CITY 20 WOODLAWN 20 WASHINGTON PARK 20 ENGLEWOOD 20 WASHINGTON PARK 20 WOODLAWN 20 ENGLEWOOD 20 E | Verified Verified Verified Verified Unverified | 2/25/2000 - 10/28/1998 |

| 20-08-428-043-0000 20-15-107-018-0000 20-08-401-025-0000 | | | | | | | |
|-------------------------------------------------------------------------------------------------------------------------------------------------------------------------------------------------------------------------------------------------------------------------------------------------------------------------------------------------------------------------------------------------------------------------------------------------------------------------------------------------------------------------------------------------------------------------------------------------------------------------------------------------------------------------------------------------------------------------------------------------------------------------------------------------------------------------------------------------------------------------------------------------------------------------------------------------------------------------------------------------------------------------------------------------------------------|------------------------------------------------------------------------------------------------------------------------------------------------------------------------------------------------------------------------------------------------------------------------------------------------------------------------------------------------------------------------------------------------------------------------------------------------------------------------------------------------------------------------------------------------------------------------------------------------------------------------------------------------------------------------------------------------------------------------------------------------------------------------------------------------------------------------------------------------------------------------------------------------------------------------------------------------------------------------------------------------------------------------------------------------------------------|-------------------------------------------------------------------------------------------------------------------------------------------------------------------------------------------------------------------------------------------------------------------------------------------------------------------------------------------------------------------------------------------------------------------------------------------------------------------------------------------------------------------------------------------------------------------------------------------------------------------------------------------------------------------------------------------------------------------------------------------------------------------------------------------------------------------------------------------------------------------------------------------------------------------------------------------------------------------------------------------------------------------------------------------------------------------------------------------------------------------------------------------------------------------------------|----------------------------|----------------------------------------------------------------------------------------------------------------------------------------------------------------------|--------------------------------------------------------------------------------------------------------------------------------------------------------------------------------------------------------------------------------------------------------------------------------------------------------------------------------------------------------------------------------------------------------------------------------------------------------------------------------------------------------------------------------------------------------------------------------------------------------------------------------------------------------------------------------------------------------------------------------------------------------------------------------------------------------------------------------------------------------------------------------------------------------------------------------------------------------------------------------------------------------------------------------------------------------------------------------------------------------------------------------------------------------------------------------------------------------------------------------------------------------------------------------------------------------------------------------------------------------------------------------------------------------------------------------------------------------------------------------------------------------------------------------------------------------------------------------------------------------------------------------------------------------------------------------------------------------------------------------------------------------------------------------------------------------------------------------------------------------------------------------------------------------------------------------------------------------------------------------------------------------------------------------------------------------------------------------------------------------------------------------|--------------------------------------------------------------------------------------------------------------------------------------------------------------------------------------------------------------------------------------------------------------------------------------------------------------------------------------------------------------------------------------------------------------------------------------------------------------------------------------------------------------------------------------------------------------------------------------------------------------------------------------------------------------------------------------------------------------------------------------------------------------------------------------------------------------------------------------------------------------------------------------------------------------------------------------------------------------------------------------------------------------------------------------------------------------------------------------------------------------------------------------------------------------------------------------------------------------------------------------------------------------------------------------------------------------------------------------------------------------------------------------------------------------------------------------------------------------------------------------------------------------------------------------------------------------------------------------------------------------------------------------------------------------------------------------------------------------------------------------------------------------------------------------------------------------------------------------------------------------------------------------------------------------------------------------------------------------------------------------------------------------------------------------------------------------------------------------------------------------------------------------------------------------------------------------------------------------------------------------------------------------------------------------------------------------------------------------------------------------------------------------------------------------------------------------------------------------------------------|-------------------------------------------------------------------------|
| | 5410 S HALSTED ST | Owned by City | - | B3-2 | 20 NEW CITY | Unverified | - |
| | 5602 S WABASH AVE | Owned by City | - | RT-4 | 20 WASHINGTON PARK | Unverified | - |
| | 5100 S ABERDEEN ST | Owned by City | - | B3-2 | 20 NEW CITY | Unverified | - |
| 20-08-216-001-0000 20-08-402-019-0000 | 5001 S ABERDEEN ST 5149 S ABERDEEN ST | Owned by City | - | RS-3 RS-3 | 20 NEW CITY 20 NEW CITY | Unverified Unverified | - |
| | | Owned by City | - | RS-3 | | | - |
| 20-08-402-038-0000 20-08-404-015-0000 | 5140 S CARPENTER ST 923 W 51ST ST | Owned by City Owned by City | - | RT-4 | 20 NEW CITY 20 NEW CITY | Unverified Unverified | - |
| 20-08-304-018-0000 | 5145 S LOOMIS BLVD | Owned by City | _ | RT-4 | 20 NEW CITY | Unverified | _ |
| 20-08-409-008-0000 | 5219 S MAY ST | Owned by City | | RS-3 | 20 NEW CITY | Unverified | _ |
| 20-09-316-029-0000 | 5320 S EMERALD AVE | Owned by City | - | RS-3 | 20 NEW CITY | Unverified | - |
| 20-09-317-028-0000 | 5312 S UNION AVE | Owned by City | - | RS-3 | 20 NEW CITY | Unverified | - |
| 20-09-324-007-0000 | 749 W 54TH ST | Owned by City | - | B1-2 | 20 NEW CITY | Unverified | - |
| 20-15-304-020-0000 | 314 E 60TH ST | Owned by City | - | RM-5 | 20 WASHINGTON PARK | Unverified | - |
| 20-09-300-013-0000 | 5133 S HALSTED ST | Owned by City | - | C1-2 | 20 NEW CITY | Unverified | - |
| 20-09-300-017-0000 | 5145 S HALSTED ST | Owned by City | - | C1-2 | 20 NEW CITY | Unverified | - |
| 20-22-207-011-0000 | 6331 S EVANS AVE | Owned by City | - | RT-4 | 20 WOODLAWN | Unverified | - |
| 20-21-204-032-0000 | 6212 S STEWART AVE | Owned by City | - | RS-3 | 20 ENGLEWOOD | Unverified | - |
| 20-22-214-015-0000 | 6447 S LANGLEY AVE | Owned by City | - | RT-4 | 20 WOODLAWN | Unverified | - |
| 20-22-215-025-0000 | 6440 S COTTAGE GROVE AVE | Owned by City | - | B3-3 RT-4 | 20 WOODLAWN | Unverified | - |
| 20-22-226-021-0000 20-21-113-032-0000 | 6614 S RHODES AVE 6442 S EGGLESTON AVE | Owned by City Owned by City | - | RT-4 | 20 WOODLAWN 20 ENGLEWOOD | Unverified Unverified | - |
| 20-21-113-032-0000 | 6433 S NORMAL BLVD | Owned by City | - | RT-4 | 20 ENGLEWOOD 20 ENGLEWOOD | Unverified | |
| 20-16-115-027-0000 | 5746 S WALLACE ST | Owned by City | _ | M1-2 | 20 ENGLEWOOD | Unverified | _ |
| 20-14-316-030-0000 | 6206 S GREENWOOD AVE | Owned by City | - | RM-5 | 20 WOODLAWN | Unverified | - |
| 20-16-420-004-0000 | 6213 S PRINCETON AVE | Owned by City | - | RS-3 | 20 ENGLEWOOD | Verified | 8/18/2010 - |
| 20-16-300-058-0000 | 701 W 59TH ST | Owned by City | - | RS-3 | 20 ENGLEWOOD | Unverified | |
| 20-16-302-036-0000 | 5919 S LOWE AVE | Owned by City | - | M1-2 | 20 ENGLEWOOD | Unverified | - |
| 20-16-303-022-0000 | 555 W 59TH ST | Owned by City | - | M1-2 | 20 ENGLEWOOD | Unverified | - |
| 20-16-313-004-0000 | 547 W 60TH PL | Owned by City | - | RS-3 | 20 ENGLEWOOD | Unverified | - |
| 20-16-314-005-0000 | 443 W 60TH PL | Owned by City | - | RS-3 | 20 ENGLEWOOD | Verified | 2/18/1997 - |
| 20-16-302-025-0000 | 612 W 60TH ST | Owned by City | - | RS-3 | 20 ENGLEWOOD | Unverified | - |
| 20-16-304-022-0000 | 512 W 60TH ST | Owned by City | - | RS-3 | 20 ENGLEWOOD | Unverified | - |
| 20-16-302-013-0000 | 5936 S WALLACE ST | Owned by City | - | M1-2 | 20 ENGLEWOOD | Unverified | |
| 20-15-120-005-0000 | 5819 S WABASH AVE | Owned by City | - | RT-4 | 20 WASHINGTON PARK | Verified | 9/28/2012 - |
| 20-21-113-013-0000 | 6441 S NORMAL BLVD 6552 S HALSTED ST | Owned by City | - | RT-4 | 20 ENGLEWOOD | Verified Unverified | 9/13/2012 - |
| 20-20-223-032-0000 20-21-122-007-0000 | 431 W 65TH PL | Owned by City Owned by City | - | B3-2 RT-4 | 20 ENGLEWOOD 20 ENGLEWOOD | Unverified | - |
| 20-21-122-007-0000 | 524 W 65TH PL | Owned by City | | RT-4 | 20 ENGLEWOOD 20 ENGLEWOOD | Unverified | |
| 20-21-119-026-0000 | 512 W 65TH PL | Owned by City | _ | RT-4 | 20 ENGLEWOOD | Unverified | |
| 20-21-121-005-0000 | 427 W 65TH ST | Owned by City | _ | RT-4 | 20 ENGLEWOOD | Unverified | _ |
| 20-21-114-017-0000 | 6449 S EGGLESTON AVE | Owned by City | - | RT-4 | 20 ENGLEWOOD | Unverified | - |
| 20-21-105-031-0000 | 6330 S NORMAL BLVD | Owned by City | - | RT-4 | 20 ENGLEWOOD | Unverified | - |
| 20-16-322-011-0000 | 517 W 62ND ST | Owned by City | - | RS-3 | 20 ENGLEWOOD | Unverified | - |
| 20-16-317-029-0000 | 6102 S STEWART AVE | Owned by City | - | RS-3 | 20 ENGLEWOOD | Unverified | |
| 20-07-230-038-0000 | 5048 S ASHLAND AVE | Owned by City | - | B3-2 | 20 NEW CITY | Unverified | - |
| 20-21-204-028-0000 | 6204 S STEWART AVE | Owned by City | - | RS-3 | 20 ENGLEWOOD | Partially Verified | 3/24/1982 - |
| 20-08-128-003-0000 | 5005 S LOOMIS BLVD | Owned by City | - | RS-3 | 20 NEW CITY | Verified | 11/26/1996 - |
| 20-23-104-032-0000 | 6451 S DREXEL AVE | Owned by City | - | RT-4 | 20 WOODLAWN | Verified | 9/22/1980 - |
| 20-21-206-013-0000 | 220 W 65TH ST | Owned by City | - | RM-5 | 20 ENGLEWOOD | Verified | 5/21/1975 - |
| 20-23-110-018-0000 | 6427 S UNIVERSITY AVE | Owned by City | - | RT-4 | 20 WOODLAWN | Verified | 5/26/1977 - |
| 20-23-212-024-0000 | 6543 S KIMBARK AVE | Owned by City | - | RS-2 | 20 WOODLAWN | Partially Verified | - |
| 20-23-104-017-0000 20-23-101-012-0000 | 6359 S DREXEL AVE | Owned by City Owned by City | - | RT-4 RM-5 | 20 WOODLAWN 20 WOODLAWN | Partially Verified | - |
| | 851 E 63RD PL | | - | RS-3 | | Partially Verified | - |
| 20-16-302-029-0000 20-16-311-009-0000 | 608 W 60TH ST 515 W 60TH ST | Owned by City Owned by City | - | RS-3 | 20 ENGLEWOOD 20 ENGLEWOOD | Partially Verified Partially Verified | |
| 20-23-204-004-0000 | 6450 S BLACKSTONE AVE | Owned by City | - | PD 894 | 20 WOODLAWN | Verified | 10/22/1979 - |
| 20-23-204-002-0000 | 6400 S BLACKSTONE AVE | Owned by City | _ | PD 894 | 20 WOODLAWN | Verified | 10/22/1979 - |
| 20-14-317-025-0000 | 1122 E 63RD ST | Owned by City | - | PD 723 | 20 WOODLAWN | Partially Verified | |
| 20-14-315-021-0000 | 6230 S ELLIS AVE | Owned by City | - | PD 1182 | 20 WOODLAWN | Partially Verified | - |
| 20-22-405-024-0000 | 6710 S EVANS AVE | Owned by City | - | RS-3 | 20 WOODLAWN | Unverified | |
| | | | | | | | - |
| 20-21-120-008-0000 | 6549 S PARNELL AVE | Owned by City | - | RT-4 | 20 ENGLEWOOD | Partially Verified | |
| 20-21-120-008-0000 20-21-122-019-0000 | 6549 S PARNELL AVE 6558 S STEWART AVE | Owned by City Owned by City | - | RT-4 RT-4 | 20 ENGLEWOOD | | |
| 20-21-120-008-0000 20-21-122-019-0000 20-16-414-039-0000 | 6558 S STEWART AVE 6066 S STATE ST | Owned by City Owned by City | - | RT-4 C1-2 | 20 ENGLEWOOD 20 WASHINGTON PARK | Partially Verified Partially Verified Verified | - - - - 3/2/1981 - |
| 20-21-120-008-0000 20-21-122-019-0000 20-16-414-039-0000 20-21-114-041-0000 | 6558 S STEWART AVE 6066 S STATE ST 420 W 65TH ST | Owned by City Owned by City Owned by City | - | RT-4 C1-2 RT-4 | 20 ENGLEWOOD 20 WASHINGTON PARK 20 ENGLEWOOD | Partially Verified Partially Verified Verified Partially Verified | |
| 20-21-120-008-0000 20-21-122-019-0000 20-16-414-039-0000 20-21-114-041-0000 20-21-113-002-0000 | 6558 S STEWART AVE 6066 S STATE ST 420 W 65TH ST 6359 S NORMAL BLVD | Owned by City Owned by City Owned by City Owned by City | - | RT-4 C1-2 RT-4 RT-4 | 20 ENGLEWOOD 20 WASHINGTON PARK 20 ENGLEWOOD 20 ENGLEWOOD | Partially Verified Partially Verified Verified Partially Verified Partially Verified | 3/2/1981 - |
| 20-21-120-008-0000 20-21-122-019-0000 20-16-414-039-0000 20-21-114-041-0000 20-21-113-002-0000 20-22-220-027-0000 | 6558 S STEWART AVE 6066 S STATE ST 420 W 65TH ST 6359 S NORMAL BLVD 6520 S CHAMPLAIN AVE | Owned by City Owned by City Owned by City Owned by City Owned by City | - - - - | RT-4 C1-2 RT-4 RT-4 RT-4 | 20 ENGLEWOOD 20 WASHINGTON PARK 20 ENGLEWOOD 20 ENGLEWOOD 20 WOODLAWN | Partially Verified Partially Verified Verified Partially Verified Partially Verified Unverified | 3/2/1981 |
| 20-21-120-008-0000 20-21-122-019-0000 20-16-414-039-0000 20-21-114-041-0000 20-21-113-002-0000 20-22-20-027-0000 20-15-401-011-0000 | 6558 S STEWART AVE 6066 S STATE ST 420 W 65TH ST 6359 S NORMAL BLVD 6520 S CHAMPLAIN AVE 6035 S DR MARTIN LUTHER KING JR DR | Owned by City Owned by City Owned by City Owned by City Owned by City Owned by City | - - - - - | RT-4 C1-2 RT-4 RT-4 RT-4 RM-5 | 20 ENGLEWOOD 20 WASHINGTON PARK 20 ENGLEWOOD 20 ENGLEWOOD 20 WOODLAWN 20 WOODLAWN | Partially Verified Partially Verified Verified Partially Verified Partially Verified Unverified Unverified | |
| 20-21-120-008-0000 20-21-122-019-0000 20-16-414-039-0000 20-21-114-041-0000 20-21-113-002-0000 20-22-220-027-0000 20-15-401-011-0000 20-16-317-030-0000 | 6558 S STEWART AVE 6066 S STATE ST 420 W 6571h ST 6359 S NORMAL BLVD 6520 S CHAMPLAIN AVE 6035 S DR MARTIN LUTHER KING JR DR 6104 S STEWART AVE | Owned by City Owned by City Owned by City Owned by City Owned by City Owned by City Owned by City | | RT-4 C1-2 RT-4 RT-4 RT-4 RM-5 RS-3 | 20 ENGLEWOOD 20 WASHINGTON PARK 20 ENGLEWOOD 20 ENGLEWOOD 20 WOODLAWN 20 WOODLAWN 20 ENGLEWOOD | Partially Verified Partially Verified Verified Partially Verified Partially Verified Unverified Unverified Partially Verified | - · · · · · · · · · · · · · · · · · · · |
| 20-21-120-008-0000 20-21-122-019-0000 20-21-124-019-0000 20-21-114-041-0000 20-21-139-002-0000 20-15-401-011-0000 20-16-317-030-0000 20-16-317-030-0000 | 6558 S STEWART AVE 6066 S STATE ST 420 W 65TH ST 6339 S NORMAL BLVD 6520 S CHAMPLAIN AVE 6035 S DR MARTIN LUTHER KING JR DR 6104 S STEWART AVE 6158 S INGLESIDE AVE | Owned by City | | RT-4 C1-2 RT-4 RT-4 RT-4 RM-5 RS-3 RM-5 | 20 ENGLEWOOD 20 WASHINGTON PARK 20 ENGLEWOOD 20 ENGLEWOOD 20 WOODLAWN 20 WOODLAWN 20 ENGLEWOOD 20 ENGLEWOOD 20 WOODLAWN | Partially Verified Partially Verified Verified Partially Verified Partially Verified Unverified Unverified Partially Verified Verified | |
| 20-21-120-008-0000 20-21-122-019-0000 20-16-414-039-0000 20-21-114-041-0000 20-21-113-002-0000 20-22-220-027-0000 20-15-401-011-0000 20-16-317-030-0000 | 6558 S STEWART AVE 6066 S STATE ST 420 W 6571h ST 6359 S NORMAL BLVD 6520 S CHAMPLAIN AVE 6035 S DR MARTIN LUTHER KING JR DR 6104 S STEWART AVE | Owned by City Owned by City Owned by City Owned by City Owned by City Owned by City Owned by City | | RT-4 C1-2 RT-4 RT-4 RT-4 RM-5 RS-3 | 20 ENGLEWOOD 20 WASHINGTON PARK 20 ENGLEWOOD 20 ENGLEWOOD 20 WOODLAWN 20 WOODLAWN 20 ENGLEWOOD | Partially Verified Partially Verified Verified Partially Verified Partially Verified Unverified Unverified Partially Verified | - · · · · · · · · · · · · · · · · · · · |
| 20-21-120-008-0000 20-21-122-019-0000 20-12-122-019-0000 20-13-140-0000 20-21-113-002-0000 20-12-20-027-0000 20-15-401-011-0000 20-16-317-030-0000 20-16-317-030-0000 20-08-417-032-0000 | 6558 S STEWART AVE 6066 S STATE ST 420 W 65TH ST 6359 S NORMAL BLVD 6520 S CHAMPLAIN AVE 6035 S DR MARTIN LUTHER KING JR DR 6104 S STEWART AVE 6165 S STEWART AVE 6158 S INGLESIDE AVE 5322 S CARPENTER ST | Owned by City | - | RT-4 C1-2 RT-4 RT-4 RT-4 RM-5 RS-3 RM-5 RS-3 | 20 ENGLEWOOD 20 WASHINGTON PARK 20 ENGLEWOOD 20 ENGLEWOOD 20 WOODLAWN 20 WOODLAWN 20 ENGLEWOOD 20 WOODLAWN 20 ENGLEWOOD 20 WOODLAWN 20 NEW CITY | Partially Verified Partially Verified Verified Partially Verified Partially Verified Unverified Partially Verified Verified Verified | |
| 20-21-120-008-0000 20-21-122-019-0000 20-21-124-019-0000 20-21-114-041-0000 20-21-113-002-0000 20-12-20-027-0000 20-15-401-011-0000 20-16-317-030-0000 20-14-308-037-0000 20-08-411-032-0000 20-08-411-016-0000 | 6558 S STEWART AVE 6066 S STATE ST 420 W 6571 ST 6359 S NORMAL BLVD 6520 S CHAMPLAIN AVE 6035 S DR MARTIN LUTHER KING JR DR 6104 S STEWART AVE 6158 S INGLESIDE AVE 5322 S CARPENTER ST 5231 S CARPENTER ST | Owned by City Owned by City | - - - | RT-4 C1-2 RT-4 RT-4 RT-4 RM-5 RS-3 RM-5 RS-3 RS-3 | 20 ENGLEWOOD 20 WASHINGTON PARK 20 ENGLEWOOD 20 ENGLEWOOD 20 WOODLAWN 20 WOODLAWN 20 ENGLEWOOD 20 WOODLAWN 20 ENGLEWOOD 20 WOODLAWN 20 NEW CITY 20 NEW CITY | Partially Verified Partially Verified Verified Partially Verified Partially Verified Unverified Unverified Partially Verified Verified Verified Verified | |
| 20-21-120-008-0000 20-21-122-019-0000 20-21-124-039-0000 20-21-114-041-0000 20-21-13-002-0000 20-15-401-011-0000 20-16-317-030-0000 20-16-308-037-0000 20-08-417-032-0000 20-08-411-016-0000 20-22-22-6018-0000 | 6558 S STEWART AVE 6066 S STATE ST 420 W 65TH ST 6359 S NORMAL BLVD 6520 S CHAMPLAIN AVE 6035 S DR MARTIN LUTHER KING JR DR 6104 S STEWART AVE 6158 S INGLESIDE AVE 5322 S CARPENTER ST 5221 S CARPENTER ST 6608 S RHODES AVE | Owned by City Owned by City | - - - | RT-4 C1-2 RT-4 RT-4 RT-4 RM-5 RS-3 RM-5 RS-3 RS-3 RT-4 | 20 ENGLEWOOD 20 WASHINGTON PARK 20 ENGLEWOOD 20 ENGLEWOOD 20 WOODLAWN 20 WOODLAWN 20 ENGLEWOOD 20 WOODLAWN 20 NEW CITY 20 NEW CITY 20 WOODLAWN | Partially Verified Partially Verified Verified Partially Verified Partially Verified Unverified Unverified Verified Verified Verified Verified Verified Unverified Unverified Unverified | 9/20/1976 - 5/28/2004 - 6/16/2004 - 3/31/1978 - |
| 20-21-120-008-0000 20-21-122-019-0000 20-21-124-039-0000 20-21-114-041-0000 20-21-113-002-0000 20-15-401-011-0000 20-16-317-030-0000 20-16-317-030-0000 20-08-417-032-0000 20-08-411-016-0000 20-22-226-018-0000 20-08-319-021-0000 20-23-220-011-0000 20-23-106-029-0000 | 6558 S STEWART AVE 6066 S STATE ST 420 W 65TH ST 6359 S NORMAL BLVD 6520 S CHAMPLAIN AVE 6035 S DR MARTIN LUTHER KING JR DR 6104 S STEWART AVE 6158 S INGLESIDE AVE 5322 S CARPENTER ST 5231 S CARPENTER ST 6608 S RHODES AVE 5408 S LOOMIS BLVD 1433 E 65TH PL 6431 S ELLIS AVE | Owned by City | - - - | RT-4 C1-2 RT-4 RT-4 RT-4 RM-5 RS-3 RM-5 RS-3 RS-3 RT-4 RT-4 RM-5 RT-4 | 20 ENGLEWOOD 20 WASHINGTON PARK 20 ENGLEWOOD 20 ENGLEWOOD 20 WOODLAWN 20 WOODLAWN 20 ENGLEWOOD 20 WOODLAWN 20 NEW CITY 20 NEW CITY 20 WOODLAWN 20 WOODLAWN 20 WOODLAWN | Partially Verified Partially Verified Verified Partially Verified Partially Verified Unverified Partially Verified Verified Verified Verified Verified Verified Verified Verified Verified Unverified Unverified Unverified Unverified | 9/20/1976 - 5/28/2004 - 6/16/2004 - 3/31/1978 - |
| 20-21-120-008-0000 20-21-122-019-0000 20-21-122-019-0000 20-21-114-041-0000 20-21-113-002-0000 20-22-220-027-0000 20-15-401-011-0000 20-16-317-030-0000 20-18-308-037-0000 20-08-417-032-0000 20-08-411-016-0000 20-28-226-018-0000 20-28-226-018-0000 20-28-319-021-0000 20-28-319-021-0000 20-28-319-031-0000 20-28-310-0000000 20-28-310-3007-0000 | 6558 S STEWART AVE 6066 S STATE ST 420 W 65TH ST 6359 S NORMAL BLVD 6520 S CHAMPLAIN AVE 6035 S DR MARTIN LUTHER KING JR DR 6104 S STEWART AVE 6158 S INGLESIDE AVE 5322 S CARPENTER ST 5231 S CARPENTER ST 5231 S CARPENTER ST 6608 S RHODES AVE 5408 S LOOMIS BLVD 1433 E 65TH PL 6431 S ELILS AVE 6419 S MARYLAND AVE | Owned by City | - - - - - - | RT-4 C1-2 RT-4 RT-4 RM-5 RS-3 RM-5 RS-3 RS-3 RT-4 RT-4 RM-5 RT-4 | 20 ENGLEWOOD 20 WASHINGTON PARK 20 ENGLEWOOD 20 ENGLEWOOD 20 WOODLAWN 20 ENGLEWOOD 20 WOODLAWN 20 ENGLEWOOD 20 WOODLAWN 20 NEW CITY 20 WOODLAWN 20 WOODLAWN 20 WOODLAWN | Partially Verified Partially Verified Verified Partially Verified Partially Verified Unverified Partially Verified Verified Verified Verified Verified Verified Unverified Unverified Unverified Unverified Unverified Unverified Unverified Unverified | 9/20/1976 - 5/28/2004 - 6/16/2004 - 3/31/1978 - |
| 20-21-120-008-0000 20-21-122-019-0000 20-12-122-019-0000 20-12-114-041-0000 20-21-113-002-0000 20-12-113-002-0000 20-15-401-011-0000 20-16-317-030-0000 20-14-308-037-0000 20-08-411-016-0000 20-22-226-018-0000 20-08-319-021-0000 20-23-106-029-0000 20-23-106-029-0000 20-23-109-002-0000 | 6558 S STEWART AVE 6066 S STATE ST 420 W 6571 ST 6359 S NORMAL BLVD 6520 S CHAMPLAIN AVE 6035 S DR MARTIN LUTHER KING JR DR 6104 S STEWART AVE 6158 S INGLESIDE AVE 5232 S CARPENTER ST 5231 S CARPENTER ST 6608 S RHODES AVE 5408 S LOOMIS BLVD 1433 E 65TH PL 6431 S ELLIS AVE 6439 S RHAVLAND AVE 6349 S GREENWOOD AVE | Owned by City | - - - | RT-4 C1-2 RT-4 RT-4 RT-4 RM-5 RS-3 RM-5 RS-3 RS-3 RT-4 RT-4 RM-5 RT-4 RT-4 RT-4 RT-4 RT-4 RT-4 | 20 ENGLEWOOD 20 WASHINGTON PARK 20 ENGLEWOOD 20 ENGLEWOOD 20 WOODLAWN 20 WOODLAWN 20 ENGLEWOOD 20 WOODLAWN 20 NEW CITY 20 NEW CITY 20 NEW CITY 20 WOODLAWN 20 NEW CITY 20 WOODLAWN | Partially Verified Partially Verified Verified Partially Verified Partially Verified Unverified Partially Verified Verified Verified Verified Verified Unverified Unverified Unverified Unverified Unverified Unverified Unverified Unverified Unverified Unverified Unverified Unverified Unverified Unverified Unverified Unverified Unverified Unverified Unverified | 9/20/1976 - 5/28/2004 - 6/16/2004 - 3/31/1978 - |
| 20-21-120-008-0000 20-21-122-019-0000 20-21-124-039-0000 20-21-114-041-0000 20-21-113-002-0000 20-15-401-011-0000 20-16-317-030-0000 20-16-317-030-0000 20-08-417-032-0000 20-08-411-016-0000 20-28-226-018-0000 20-08-319-021-0000 20-23-106-029-0000 20-23-106-029-0000 20-23-108-007-0000 20-23-108-007-0000 20-23-114-038-0000 | 6558 S STEWART AVE 6066 S STATE ST 420 W 65TH ST 6339 S NORMAL BLVD 6520 S CHAMPLAIN AVE 6035 S DR MARTIN LUTHER KING JR DR 6104 S STEWART AVE 6158 S INGLESIDE AVE 5322 S CARPENTER ST 5221 S CARPENTER ST 5221 S CARPENTER ST 5408 S RHODES AVE 5408 S LOOMIS BLVD 1433 E 65TH PL 6431 S ELLIS AVE 6419 S MARYLAND AVE 6349 S GREENWOOD AVE 6556 S INGLESIDE AVE | Owned by City | - - - - - - | RT-4 C1-2 RT-4 RT-4 RT-4 RM-5 RS-3 RM-5 RS-3 RS-3 RT-4 RT-4 RM-5 RT-4 RT-4 RT-4 RT-4 RT-4 | 20 ENGLEWOOD 20 WASHINGTON PARK 20 ENGLEWOOD 20 ENGLEWOOD 20 WOODLAWN 20 WOODLAWN 20 ENGLEWOOD 20 WOODLAWN 20 NEW CITY 20 WOODLAWN 20 NEW CITY 20 WOODLAWN 20 NEW CITY 20 WOODLAWN | Partially Verified Partially Verified Verified Partially Verified Partially Verified Unverified Partially Verified Verified Verified Verified Verified Verified Unverified Unverified Unverified Unverified Unverified Unverified Unverified Unverified Unverified Unverified Unverified Unverified Unverified Unverified Unverified Unverified Unverified Unverified Unverified Unverified Unverified Unverified Unverified Unverified Unverified Unverified Unverified Unverified Unverified Unverified Unverified Unverified Unverified Unverified Unverified Unverified Unverified Unverified Unverified Unverified Unverified Unverified Unverified Unverified Unverified Unverified Unverified Unverified Unverified Unverified Unverified Unverified Unverified Unverified Unverified Unverified Unverified Unverified Unverified Unverified Unverified Unverified Unverified Unverified Unverified Unverified Unverified Unverified Unverified Unverified Unverified Unverified Unverified Unverified Unverified Unverified Unverified Unverified Unverified Unverified Unverified Unverified Unverified Unverified Unverified Unverified Unverified Unverified Unverified Unverified Unverified Unverified Unverified Unverified Unverified Unverified Unverified Unverified Unverified Unverified Unverified Unverified Unverified Unverified Unverified Unverified Unverified Unverified Unverified Unverified Unverified Unverified Unverified Unverified Unverified Unverified Unverified Unverified Unverified Unverified Unverified Unverified Unverified Unverified Unverified Unverified Unverified Unverified Unverified Unverified Unverified Unverified Unverified Unverified Unverified Unverified Unverified Unverified Unverified Unverified Unverified Unverified Unverified Unverified Unverified Unverified Unverified Unverified Unverified Unverified Unverified Unverified Unverified Unverified Unverified Unverified Un | 9/20/1976 - 5/28/2004 - 6/16/2004 - 3/31/1978 - |
| 20-21-120-008-0000 20-21-122-019-0000 20-12-122-019-0000 20-12-114-041-0000 20-21-113-002-0000 20-22-220-027-0000 20-15-401-011-0000 20-16-317-030-0000 20-16-317-030-0000 20-08-417-032-0000 20-08-411-016-0000 20-28-216-018-0000 20-28-226-011-0000 20-23-106-029-0000 20-23-109-002-0000 20-23-109-002-0000 20-23-114-038-0000 20-23-114-038-0000 20-23-116-038-0000 | 6558 S STEWART AVE 6066 S STATE ST 420 W 65TH ST 6359 S NORMAL BLUD 6520 S CHAMPLAIN AVE 6035 D R MARTIN LUTHER KING JR DR 6104 S STEWART AVE 6158 S INGLESIDE AVE 5322 S CARPENTER ST 5231 S CARPENTER ST 5231 S CARPENTER ST 6608 S RHODES AVE 5408 S LOOMIS BLVD 1433 E 65TH PL 6431 S ELLIS AVE 6419 S MARYLAND AVE 6349 S GREENWOOD AVE 6556 S INGLESIDE AVE | Owned by City | | RT-4 C1-2 RT-4 RT-4 RT-4 RM-5 RS-3 RM-5 RS-3 RT-4 RT-4 RT-4 RT-4 RT-4 RT-4 RT-4 RT-4 | 20 ENGLEWOOD 20 WASHINGTON PARK 20 ENGLEWOOD 20 ENGLEWOOD 20 WOODLAWN 20 WOODLAWN 20 ENGLEWOOD 20 WOODLAWN 20 ENGLEWOOD 20 WOODLAWN 20 NEW CITY 20 NEW CITY 20 NEW CITY 20 NEW CITY 20 WOODLAWN | Partially Verified Partially Verified Verified Partially Verified Partially Verified Unverified Partially Verified Verified Verified Verified Verified Unverified Unverified Unverified Unverified Unverified Unverified Unverified Unverified Unverified Unverified Unverified Unverified Unverified Unverified Unverified Unverified Unverified Unverified Unverified Unverified Unverified Unverified Unverified Unverified Unverified Unverified Unverified U | 9/20/1976 - 5/28/2004 - 6/16/2004 - 3/31/1978 - |
| 20-21-120-008-0000 20-21-122-019-0000 20-21-122-019-0000 20-21-114-041-0000 20-21-113-002-0000 20-12-113-002-0000 20-15-401-011-0000 20-16-317-030-0000 20-18-417-032-0000 20-08-417-032-0000 20-08-411-016-0000 20-22-226-018-0000 20-23-106-029-0000 20-23-106-029-0000 20-23-114-038-0000 20-23-114-038-0000 20-23-114-038-0000 20-23-114-038-0000 20-23-114-038-0000 20-23-114-038-0000 20-23-114-038-0000 20-23-114-038-0000 20-23-114-038-0000 20-23-114-038-0000 | 6558 S STEWART AVE 6066 S STATE ST 420 W 6571 ST 6359 S NORMAL BLVD 6520 S CHAMPLAIN AVE 6035 S DR MARTIN LUTHER KING JR DR 6104 S STEWART AVE 6158 S INGLESIDE AVE 5322 S CARPENTER ST 5221 S CARPENTER ST 5231 S CARPENTER ST 6608 S RHODES AVE 5408 S LOOMIS BLVD 1433 E 65TH PL 6431 S ELLIS AVE 6439 S RERVLAND AVE 6349 S GREENWOOD AVE 6556 S INGLESIDE AVE 6310 S GREENWOOD AVE 61316 KERSENWOOD AVE | Owned by City | - - - - - - | RT-4 C1-2 RT-4 RT-4 RT-4 RM-5 RS-3 RM-5 RS-3 RT-4 RT-4 RT-4 RT-4 RT-4 RT-4 RT-4 RT-4 | 20 ENGLEWOOD 20 WASHINGTON PARK 20 ENGLEWOOD 20 ENGLEWOOD 20 WOODLAWN 20 WOODLAWN 20 ENGLEWOOD 20 WOODLAWN 20 NEW CITY 20 NEW CITY 20 WOODLAWN | Partially Verified Partially Verified Verified Partially Verified Partially Verified Unverified Partially Verified Verified Verified Verified Verified Unverified Unverified Unverified Unverified Unverified Unverified Unverified Unverified Unverified Unverified Unverified Unverified Unverified Unverified Unverified Unverified Unverified Unverified Unverified Unverified Unverified Unverified Unverified Unverified Unverified Unverified Unverified Unverified Unverified Unverified Unverified Unverified Unverified Unverified Unverified Unverified Unverified Unverified Unverified Unverified Unverified Unverified Unverified Unverified Unverified Unverified Unverified Unverified Unverified Unverified Unverified Unverified Unverified Unverified Unverified Unverified Unverified Unverified Unverified Unverified Unverified Unverified Unverified Unverified Unverified Unverified Unverified Unverified Unverified Unverified Unverified Unverified Unverified Unverified Unverified Unverified Unverified Unverified Unverified Unverified Unverified Unverified Unverified Unverified Unverified Unverified Unverified Unverified Unverified Unverified Unverified Unverified Unverified Unverified Unverified Unverified Unverified Unverified Unverified Unverified Unverified Unverified Unverified Unverified Unverified Unverified Unverified Unverified Unverified Unverified Unverified Unverified Unverified Unverified Unverified Unverified Unverified Unverified Unverified Unverified Unverified Unverified Unverified Unverified Unverified Unverified Unverified Unverified Unverified Unverified Unverified Unverified Unverified Unverified Unverified Unverified Unverified Unverified Unverified Unverified Unverified Unverified Unverified Unverified Unverified Unverified Unverified Unverified Unverified Unverified Unverified Unverified Unverified Unverified Unverified Unverified Unverified | 9/20/1976 - 5/28/2004 - 6/16/2004 - 3/31/1978 - 1/14/2002 - |
| 20-21-120-008-0000 20-21-122-019-0000 20-21-122-019-0000 20-21-114-041-0000 20-21-114-041-0000 20-12-130-0000 20-15-401-011-0000 20-16-317-030-0000 20-18-308-037-0000 20-08-417-032-0000 20-08-411-016-0000 20-08-319-021-0000 20-23-106-029-0000 20-23-106-029-0000 20-23-106-029-0000 20-23-106-039-0000 20-23-106-039-0000 20-23-106-039-0000 20-23-106-039-0000 20-23-106-039-0000 20-08-305-007-0000 | 6558 S STEWART AVE 6066 S STATE ST 420 W 6571 ST 6339 S NORMAL BLVD 6520 S CHAMPLAIN AVE 6035 S DR MARTIN LUTHER KING JR DR 6104 S STEWART AVE 6158 S INGLESIDE AVE 5322 S CARPENTER ST 5221 S CARPENTER ST 5221 S CARPENTER ST 5231 S CARPENTER ST 6608 S RHODES AVE 5408 S LOOMIS BLVD 1433 E 6571 PL 6431 S ELLIS AVE 6419 S MARYLAND AVE 6539 S GREENWOOD AVE 6556 S INGLESIDE AVE 6310 S GREENWOOD AVE 134 E 6580 ST 1340 W 51ST ST | Owned by City | | RT-4 C1-2 RT-4 RT-4 RT-4 RT-5 RS-3 RM-5 RS-3 RT-4 RT-4 RT-4 RT-4 RT-4 RT-4 RT-4 RT-4 | 20 ENGLEWOOD 20 WASHINGTON PARK 20 ENGLEWOOD 20 ENGLEWOOD 20 ENGLEWOOD 20 WOODLAWN 20 ENGLEWOOD 20 WOODLAWN 20 ENGLEWOOD 20 WOODLAWN 20 NEW CITY 20 NEW CITY 20 WOODLAWN 20 NEW CITY 20 WOODLAWN 20 NEW CITY | Partially Verified Partially Verified Verified Partially Verified Partially Verified Unverified Partially Verified Verified Verified Verified Verified Unverified Unverified Unverified Unverified Unverified Unverified Unverified Unverified Unverified Unverified Unverified Unverified Unverified Unverified Unverified Unverified Unverified Unverified Unverified Unverified Unverified Unverified Unverified Unverified Unverified Unverified Unverified Unverified Unverified Unverified Unverified Unverified Unverified Unverified Unverified Unverified Unverified Unverified Unverified Unverified Unverified Unverified Unverified Unverified Unverified Unverified Unverified Unverified Unverified Unverified Unverified Unverified Unverified Unverified Unverified Unverified Unverified Unverified Unverified Unverified Unverified Unverified Unverified Unverified Unverified Unverified Unverified Unverified Unverified Unverified Unverified Unverified Unverified Unverified Unverified Unverified Unverified Unverified Unverified Unverified Unverified Unverified Unverified Unverified Unverified Unverified Unverified Unverified Unverified Unverified Unverified Unverified Unverified Unverified Unverified Unverified Unverified Unverified Unverified Unverified Unverified Unverified Unverified Unverified Unverified Unverified Unverified Unverified Unverified Unverified Unverified Unverified Unverified Unverified Unverified Unverified Unverified Unverified Unverified Unverified Unverified Unverified Unverified Unverified Unverified Unverified Unverified Unverified Unverified Unverified Unverified Unverified Unverified Unverified Unverified Unverified Unverified Unverified Unverified Unverified Unverified Unverified Unverified Unverified Unverified Unverified Unverified Unverified Unverified Unverified Unverified Unverified Unverified Unverified Unverified Unverified Unverified | 9/20/1976 - 5/28/2004 - 6/16/2004 - 3/31/1978 - |
| 20-21-120-008-0000 20-21-122-019-0000 20-21-122-019-0000 20-21-114-041-0000 20-21-113-002-0000 20-22-20-0027-0000 20-15-401-011-0000 20-16-317-030-0000 20-16-317-030-0000 20-08-417-032-0000 20-08-411-016-0000 20-23-216-018-0000 20-23-216-018-0000 20-23-103-007-0000 20-23-109-002-0000 20-23-109-002-0000 20-23-106-039-0000 20-13-109-0000 20-13-109-0000 20-13-109-0000 20-13-109-00000 20-13-109-00000 20-15-113-018-0000 | 6558 S STEWART AVE 6066 S STATE ST 420 W 65TH ST 6359 S NORMAL BLUD 6520 S CHAMPLAIN AVE 6035 D R MARTIN LUTHER KING JR DR 6104 S STEWART AVE 6158 S INGLESIDE AVE 5322 S CARPENTER ST 5231 S CARPENTER ST 5231 S CARPENTER ST 6608 S RHODES AVE 5408 S LOOMIS BLVD 1433 E 65TH PL 6431 S ELLIS AVE 6419 S MARYLAND AVE 6349 S GREENWOOD AVE 6349 S GREENWOOD AVE 6310 S GREENWOOD AVE 1134 E 63RD ST 1307 W 51ST ST 5755 S STATE ST | Owned by City | | RT-4 C1-2 RT-4 RT-4 RT-4 RM-5 RS-3 RM-5 RS-3 RT-4 RT-4 RT-4 RT-4 RT-4 RT-4 RT-4 RT-4 | 20 ENGLEWOOD 20 WASHINGTON PARK 20 ENGLEWOOD 20 ENGLEWOOD 20 WOODLAWN 20 WOODLAWN 20 ENGLEWOOD 20 WOODLAWN 20 ENGLEWOOD 20 WOODLAWN 20 NEW CITY 20 NEW CITY 20 NEW CITY 20 WOODLAWN 20 NEW CITY 20 WASHINGTON PARK | Partially Verified Partially Verified Verified Partially Verified Partially Verified Unverified Unverified Verified Verified Verified Verified Unverified Unverified Unverified Unverified Unverified Unverified Unverified Unverified Unverified Unverified Unverified Unverified Unverified Unverified Unverified Unverified Unverified Unverified Unverified Unverified Unverified Unverified Unverified Unverified Unverified Unverified Unverified Unverified Unverified Unverified Unverified Unverified Unverified Unverified Unverified Unverified Unverified Unverified Unverified Unverified Unverified Unverified Unverified Unverified Unverified Unverified Unverified Unverified Unverified Unverified Unverified Unverified Unverified Unverified Unverified Unverified Unverified Unverified Unverified Unverified Unverified Unverified Unverified Unverified Unverified Unverified Unverified Unverified Unverified Unverified Unverified Unverified Unverified Unverified Unverified Unverified Unverified Unverified Unverified Unverified Unverified Unverified Unverified Unverified Unverified Unverified Unverified Unverified Unverified Unverified Unverified Unverified Unverified Unverified Unverified Unverified Unverified Unverified Unverified Unverified Unverified Unverified Unverified Unverified Unverified Unverified Unverified Unverified Unverified Unverified Unverified Unverified Unverified Unverified Unverified Unverified Unverified Unverified Unverified Unverified Unverified Unverified Unverified Unverified Unverified Unverified Unverified Unverified Unverified Unverified Unverified Unverified Unverified Unverified Unverified Unverified Unverified Unverified Unverified Unverified Unverified Unverified Unverified Unverified Unverified Unverified Unverified Unverified Unverified Unverified Unverified Unverified Unverified Unverified Unverified Unverified Unverified Unverifi | 9/20/1976 - 5/28/2004 - 6/16/2004 - 3/31/1978 - 1/14/2002 - |
| 20-21-120-008-0000 20-21-122-019-0000 20-21-124-019-0000 20-21-114-041-0000 20-21-113-002-0000 20-12-30-0000 20-13-401-011-0000 20-13-401-011-0000 20-13-401-011-0000 20-14-308-037-0000 20-08-411-016-0000 20-08-411-016-0000 20-08-411-016-0000 20-23-106-029-0000 20-23-106-029-0000 20-23-104-0000 20-23-114-038-0000 20-23-114-038-0000 20-23-114-038-0000 20-13-113-018-0000 20-13-113-018-0000 20-13-113-018-0000 20-15-117-011-0000 | 6558 S STEWART AVE 6066 S STATE ST 420 W 6571 ST 6359 S NORMAL BLVD 6520 S CHAMPLAIN AVE 6035 S DR MARTIN LUTHER KING JR DR 6104 S STEWART AVE 6158 S INGLESIDE AVE 5322 S CARPENTER ST 5231 S CARPENTER ST 5231 S CARPENTER ST 6608 S RHODES AVE 5408 S LOOMIS BLVD 1433 E 65TH PL 6431 S ELLIS AVE 6431 S ELLIS AVE 6349 S GREENWOOD AVE 6349 S GREENWOOD AVE 6310 S GREENWOOD AVE 1134 E 63RD ST 1307 W 515T ST 5755 S STATE ST 5755 S STATE ST 5751 S PRAIRIE AVE | Owned by City | | RT-4 C1-2 RT-4 RT-4 RT-4 RT-5 RS-3 RM-5 RS-3 RT-4 RT-4 RT-4 RT-4 RT-4 RT-4 RT-4 RT-4 | 20 ENGLEWOOD 20 WASHINGTON PARK 20 ENGLEWOOD 20 ENGLEWOOD 20 WOODLAWN 20 WOODLAWN 20 ENGLEWOOD 20 WOODLAWN 20 NEW CITY 20 NEW CITY 20 WOODLAWN 20 WOOD | Partially Verified Partially Verified Verified Partially Verified Partially Verified Unverified Partially Verified Verified Verified Verified Verified Unverified Unverified Unverified Unverified Unverified Unverified Unverified Unverified Unverified Unverified Unverified Unverified Unverified Unverified Unverified Unverified Unverified Unverified Unverified Unverified Unverified Unverified Unverified Unverified Unverified Unverified Unverified Unverified Unverified Unverified Unverified Unverified Unverified Unverified Unverified Unverified Unverified Unverified Unverified Unverified Unverified Unverified Unverified Unverified Unverified Unverified Unverified Unverified Unverified Unverified Unverified Unverified Unverified Unverified Unverified Unverified Unverified Unverified Unverified Unverified Unverified Unverified Unverified Unverified Unverified Unverified Unverified Unverified Unverified Unverified Unverified Unverified Unverified Unverified Unverified Unverified Unverified Unverified Unverified Unverified Unverified Unverified Unverified Unverified Unverified Unverified Unverified Unverified Unverified Unverified Unverified Unverified Unverified Unverified Unverified Unverified Unverified Unverified Unverified Unverified Unverified Unverified Unverified Unverified Unverified Unverified Unverified Unverified Unverified Unverified Unverified Unverified Unverified Unverified Unverified Unverified Unverified Unverified Unverified Unverified Unverified Unverified Unverified Unverified Unverified Unverified Unverified Unverified Unverified Unverified Unverified Unverified Unverified Unverified Unverified Unverified Unverified Unverified Unverified Unverified Unverified Unverified Unverified Unverified Unverified Unverified Unverified Unverified Unverified Unverified Unverified Unverified Unverified Unverified Unverified Unverified Unverified | 9/20/1976 - 5/28/2004 - 6/16/2004 - 3/31/1978 - 1/14/2002 - |
| 20-21-120-008-0000 20-21-122-019-0000 20-21-122-019-0000 20-21-114-041-0000 20-21-113-002-0000 20-22-20-0027-0000 20-15-401-011-0000 20-16-317-030-0000 20-16-317-030-0000 20-08-417-032-0000 20-08-411-016-0000 20-23-216-018-0000 20-23-216-018-0000 20-23-103-007-0000 20-23-109-002-0000 20-23-109-002-0000 20-23-106-039-0000 20-13-109-0000 20-13-109-0000 20-13-109-0000 20-13-109-00000 20-13-109-00000 20-15-113-018-0000 | 6558 S STEWART AVE 6066 S STATE ST 420 W 65TH ST 6359 S NORMAL BLUD 6520 S CHAMPLAIN AVE 6035 D R MARTIN LUTHER KING JR DR 6104 S STEWART AVE 6158 S INGLESIDE AVE 5322 S CARPENTER ST 5231 S CARPENTER ST 5231 S CARPENTER ST 6608 S RHODES AVE 5408 S LOOMIS BLVD 1433 E 65TH PL 6431 S ELLIS AVE 6419 S MARYLAND AVE 6349 S GREENWOOD AVE 6349 S GREENWOOD AVE 6310 S GREENWOOD AVE 1134 E 63RD ST 1307 W 51ST ST 5755 S STATE ST | Owned by City | | RT-4 C1-2 RT-4 RT-4 RT-4 RT-5 RS-3 RS-3 RS-3 RS-3 RT-4 RT-4 RT-4 RT-4 RT-4 RT-4 RT-4 RT-4 | 20 ENGLEWOOD 20 WASHINGTON PARK 20 ENGLEWOOD 20 ENGLEWOOD 20 WOODLAWN 20 WOODLAWN 20 ENGLEWOOD 20 WOODLAWN 20 ENGLEWOOD 20 WOODLAWN 20 NEW CITY 20 NEW CITY 20 NEW CITY 20 WOODLAWN 20 NEW CITY 20 WASHINGTON PARK | Partially Verified Partially Verified Verified Partially Verified Partially Verified Unverified Unverified Verified Verified Verified Verified Unverified Unverified Unverified Unverified Unverified Unverified Unverified Unverified Unverified Unverified Unverified Unverified Unverified Unverified Unverified Unverified Unverified Unverified Unverified Unverified Unverified Unverified Unverified Unverified Unverified Unverified Unverified Unverified Unverified Unverified Unverified Unverified Unverified Unverified Unverified Unverified Unverified Unverified Unverified Unverified Unverified Unverified Unverified Unverified Unverified Unverified Unverified Unverified Unverified Unverified Unverified Unverified Unverified Unverified Unverified Unverified Unverified Unverified Unverified Unverified Unverified Unverified Unverified Unverified Unverified Unverified Unverified Unverified Unverified Unverified Unverified Unverified Unverified Unverified Unverified Unverified Unverified Unverified Unverified Unverified Unverified Unverified Unverified Unverified Unverified Unverified Unverified Unverified Unverified Unverified Unverified Unverified Unverified Unverified Unverified Unverified Unverified Unverified Unverified Unverified Unverified Unverified Unverified Unverified Unverified Unverified Unverified Unverified Unverified Unverified Unverified Unverified Unverified Unverified Unverified Unverified Unverified Unverified Unverified Unverified Unverified Unverified Unverified Unverified Unverified Unverified Unverified Unverified Unverified Unverified Unverified Unverified Unverified Unverified Unverified Unverified Unverified Unverified Unverified Unverified Unverified Unverified Unverified Unverified Unverified Unverified Unverified Unverified Unverified Unverified Unverified Unverified Unverified Unverified Unverified Unverified Unverified Unverifi | 9/20/1976 - 5/28/2004 - 6/16/2004 - 3/31/1978 - 1/14/2002 - |
| 20-21-120-008-0000 20-21-122-019-0000 20-21-122-019-0000 20-21-114-041-0000 20-21-114-041-0000 20-21-13-002-0000 20-15-401-011-0000 20-16-317-030-0000 20-18-308-037-0000 20-08-417-032-0000 20-08-411-016-0000 20-28-226-018-0000 20-28-319-021-0000 20-23-106-029-0000 20-23-106-029-0000 20-23-106-039-0000 20-23-106-039-0000 20-23-106-039-0000 20-15-113-018-0000 20-15-113-018-0000 20-15-113-018-0000 20-15-113-018-0000 20-16-213-012-0000 | 6558 S STEWART AVE 6066 S STATE ST 420 W 65TH ST 6359 S NORMAL BLVD 6520 S CHAMPLAIN AVE 6035 S DR MARTIN LUTHER KING JR DR 6104 S STEWART AVE 6158 S INGLESIDE AVE 5322 S CARPENTER ST 5231 S CARPENTER ST 6608 S RHODES AVE 5408 S LOOMIS BLVD 1433 E 65TH PL 6431 S ELIIS AVE 6419 S MARYLAND AVE 6349 S GREENWOOD AVE 6536 S INGLESIDE AVE 1334 E 63RD ST 1307 W 51ST ST 5755 S STATE ST 57551 S PRAIRIE AVE 5729 S LA SALLE ST | Owned by City | | RT-4 C1-2 RT-4 RT-4 RT-4 RT-5 RS-3 RS-3 RS-3 RS-3 RS-3 RT-4 RT-4 RT-4 RT-4 RT-4 RT-4 RT-4 RT-4 | 20 ENGLEWOOD 20 WASHINGTON PARK 20 ENGLEWOOD 20 ENGLEWOOD 20 ENGLEWOOD 20 WOODLAWN 20 WOODLAWN 20 ENGLEWOOD 20 WOODLAWN 20 NEW CITY 20 NEW CITY 20 WOODLAWN 20 NEW CITY 20 WOODLAWN 20 NEW CITY 20 WASHINGTON PARK 20 WASHINGTON PARK 20 ENGLEWOOD | Partially Verified Partially Verified Verified Partially Verified Partially Verified Unverified Partially Verified Verified Verified Verified Verified Unverified Unverified Unverified Unverified Unverified Unverified Unverified Unverified Unverified Unverified Unverified Unverified Unverified Unverified Unverified Unverified Unverified Unverified Unverified Unverified Unverified Unverified Unverified Unverified Unverified Unverified Unverified Unverified Unverified Unverified Unverified Unverified Unverified Unverified Unverified Unverified Unverified Unverified Unverified Unverified Unverified Unverified Unverified Unverified Unverified Unverified Unverified Unverified Unverified Unverified Unverified Unverified Unverified Unverified Unverified Unverified Unverified Unverified Unverified Unverified Unverified Unverified Unverified Unverified Unverified Unverified Unverified Unverified Unverified Unverified Unverified Unverified Unverified Unverified Unverified Unverified Unverified Unverified Unverified Unverified Unverified Unverified Unverified Unverified Unverified Unverified Unverified Unverified Unverified Unverified Unverified Unverified Unverified Unverified Unverified Unverified Unverified Unverified Unverified Unverified Unverified Unverified Unverified Unverified Unverified Unverified Unverified Unverified Unverified Unverified Unverified Unverified Unverified Unverified Unverified Unverified Unverified Unverified Unverified Unverified Unverified Unverified Unverified Unverified Unverified Unverified Unverified Unverified Unverified Unverified Unverified Unverified Unverified Unverified Unverified Unverified Unverified Unverified Unverified Unverified Unverified Unverified Unverified Unverified Unverified Unverified Unverified Unverified Unverified Unverified Unverified Unverified Unverified Unverified Unverified Unverified Unverified | 9/20/1976 - 5/28/2004 - 6/16/2004 - 3/31/1978 - 1/14/2002 |
| 20-21-120-008-0000 20-21-122-019-0000 20-21-122-019-0000 20-21-114-041-0000 20-21-113-002-0000 20-22-20-027-0000 20-15-401-011-0000 20-16-317-030-0000 20-16-317-030-0000 20-08-417-032-0000 20-08-411-016-0000 20-08-411-016-0000 20-23-220-011-0000 20-23-210-0000 20-23-210-0000 20-23-109-0000 20-23-109-002-0000 20-23-109-002-0000 20-23-109-0000 20-13-113-018-0000 20-15-117-011-0000 20-15-117-011-0000 20-16-213-012-0000 | 6558 S STEWART AVE 6066 S STATE ST 420 W 65TH ST 6359 S NORMAL BLVD 6520 S CHAMPLAIN AVE 6035 D R MARTIN LUTHER KING JR DR 6104 S STEWART AVE 6158 S INGLESIDE AVE 5322 S CARPENTER ST 5221 S CARPENTER ST 5231 S CARPENTER ST 6608 S RHODES AVE 5408 S LOOMIS BLVD 1433 E 65TH PL 6431 S ELLIS AVE 64419 S MARYLAND AVE 6349 S GREENWOOD AVE 6349 S GREENWOOD AVE 6349 S GREENWOOD AVE 1134 E 63RD ST 1307 W 51ST ST 5755 S STATE ST 5751 S PRAIRIE AVE 5729 S LA SALLE ST 5801 S PRINCETON AVE | Owned by City | | RT-4 C1-2 RT-4 RT-4 RT-4 RT-5 RS-3 RM-5 RS-3 RS-3 RT-4 RT-4 RT-4 RT-4 RT-4 RT-4 RT-4 RT-4 | 20 ENGLEWOOD 20 WASHINGTON PARK 20 ENGLEWOOD 20 ENGLEWOOD 20 WOODLAWN 20 WOODLAWN 20 ENGLEWOOD 20 WOODLAWN 20 ENGLEWOOD 20 WOODLAWN 20 NEW CITY 20 WOODLAWN 20 WOO | Partially Verified Partially Verified Verified Verified Invertified Unverified Unverified Unverified Verified Verified Verified Verified Verified Verified Verified Unverified | 9/20/1976 - 5/28/2004 - 6/16/2004 - 3/31/1978 - 1/14/2002 |
| 20-21-120-008-0000 20-21-122-019-0000 20-12-122-019-0000 20-12-114-041-0000 20-21-114-041-0000 20-21-113-002-0000 20-15-401-011-0000 20-16-317-030-0000 20-16-317-030-0000 20-08-417-032-0000 20-08-411-016-0000 20-08-411-016-0000 20-23-210-010-0000 20-23-103-007-0000 20-23-103-007-0000 20-23-103-007-0000 20-23-103-007-0000 20-23-103-007-0000 20-15-113-018-0000 20-15-117-011-0000 20-16-217-001-0000 20-16-217-001-0000 20-16-217-001-0000 20-16-217-001-0000 20-16-217-001-0000 20-16-217-001-0000 20-16-217-001-0000 20-16-117-001-0000 20-16-117-001-0000 20-16-117-001-0000 20-16-117-001-0000 20-16-117-003-0000 20-16-117-003-0000 20-16-117-003-0000 | 6558 S STEWART AVE 6066 S STATE ST 420 W 65TH ST 6359 S NORMAL BLVD 6520 S CHAMPLAIN AVE 6035 D R MARTIN LUTHER KING JR DR 6104 S STEWART AVE 6138 S INGLESIDE AVE 5322 S CARPENTER ST 5231 S CARPENTER ST 5231 S CARPENTER ST 6608 S RHODES AVE 5408 S LOOMIS BLVD 1433 E 65TH PL 6431 S ELLIS AVE 64419 S MARYLAND AVE 6349 S GREENWOOD AVE 6359 S GREENWOOD AVE 1134 E 63RD ST 1307 W 51ST ST 5751 S PRAIRIE AVE 5751 S PRAIRIE AVE 5791 S PRINCETON AVE 5529 S STEWART AVE 6138 S PRINCETON AVE 5539 S STEWART AVE 6138 S PRINCETON AVE 5539 S STEWART AVE 6138 S PRINCETON AVE | Owned by City | | RT-4 C1-2 RT-4 RT-4 RT-4 RT-5 RS-3 RM-5 RS-3 RS-3 RT-4 RM-5 RT-4 RM-5 RT-4 RT-4 RT-4 RT-4 RT-4 RT-4 RT-4 RT-4 | 20 ENGLEWOOD 20 WASHINGTON PARK 20 ENGLEWOOD 20 ENGLEWOOD 20 WOODLAWN 20 WOODLAWN 20 ENGLEWOOD 20 WOODLAWN 20 ENGLEWOOD 20 WOODLAWN 20 NEW CITY 20 WOODLAWN 20 ENGLEWOOD 20 ENGLEWOOD 20 ENGLEWOOD 20 ENGLEWOOD 20 ENGLEWOOD 20 WASHINGTON PARK | Partially Verified Partially Verified Verified Verified Invertified Unverified Unverified Unverified Verified Verified Verified Verified Verified Verified Verified Unverified | 9/20/1976 - 5/28/2004 - 6/16/2004 - 3/31/1978 - 1/14/2002 |
| 20-21-120-008-0000 20-21-122-019-0000 20-21-122-019-0000 20-21-114-041-0000 20-21-114-041-0000 20-21-13-002-0000 20-15-401-011-0000 20-16-317-030-0000 20-16-317-030-0000 20-18-319-03000 20-08-411-016-0000 20-28-210-110-0000 20-28-210-0001 20-28-310-001-0000 20-23-106-029-0000 20-23-108-0000 20-23-114-038-0000 20-23-114-038-0000 20-23-106-039-0000 20-23-114-038-0000 20-15-113-018-0000 20-16-213-011-0000 20-16-213-011-0000 20-16-213-011-0000 20-16-217-001-0000 20-16-217-001-0000 20-16-117-001-0000 20-16-117-001-0000 20-16-117-001-0000 20-16-117-001-0000 20-16-117-001-0000 20-16-117-001-0000 20-16-117-001-0000 20-16-117-001-0000 20-16-117-001-0000 20-16-117-001-0000 20-16-117-001-0000 20-16-117-001-0000 20-16-117-001-0000 20-16-117-001-0000 20-16-117-001-0000 | 6558 S STEWART AVE 6066 S STATE ST 420 W 6571 ST 6339 S NORMAL BLVD 6520 S CHAMPLAIN AVE 6035 D R MARTIN LUTHER KING JR DR 6104 S STEWART AVE 6138 S INGLESIDE AVE 5322 S CARPENTER ST 5231 S CARPENTER ST 5231 S CARPENTER ST 6608 S RHODES AVE 5408 S LOOMIS BLVD 1433 E 65TH PL 6431 S ELLIS AVE 6431 S ELLIS AVE 6349 S GREENWOOD AVE 6349 S GREENWOOD AVE 6349 S GREENWOOD AVE 1134 E 63RD ST 1307 W 51ST ST 5755 S STATE ST 5751 S PRAIRIE AVE 5729 S LA SALLE ST 5801 S PRINCETON AVE 5529 S STEWART AVE 6138 S PRINCETON AVE 5530 S INDIANA AVE | Owned by City | | RT-4 C1-2 RT-4 RT-4 RT-4 RT-5 RS-3 RS-3 RS-3 RS-3 RT-4 RT-4 RT-4 RT-4 RT-4 RT-4 RT-4 RT-4 | 20 ENGLEWOOD 20 WASHINGTON PARK 20 ENGLEWOOD 20 ENGLEWOOD 20 WOODLAWN 20 ENGLEWOOD 20 WOODLAWN 20 ENGLEWOOD 20 WOODLAWN 20 NEW CITY 20 WOODLAWN 20 ENGLEWOOD 20 WASHINGTON PARK | Partially Verified Partially Verified Verified Verified Inverified Unverified Unverified Verified Verified Verified Verified Verified Verified Verified Unverified | 9/20/1976 - 5/28/2004 - 6/16/2004 - 3/31/1978 - 1/14/2002 |
| 20-21-120-008-0000 20-21-122-013-0000 20-21-122-013-0000 20-21-114-041-0000 20-21-114-041-0000 20-21-113-002-0000 20-15-401-011-0000 20-16-317-030-0000 20-18-401-011-0000 20-08-411-032-0000 20-08-417-032-0000 20-08-419-010-0000 20-23-226-018-0000 20-23-106-029-0000 20-23-106-029-0000 20-23-106-029-0000 20-23-106-029-0000 20-23-106-029-0000 20-23-106-029-0000 20-23-106-029-0000 20-23-106-029-0000 20-23-106-029-0000 20-15-113-018-0000 20-16-213-012-0000 20-16-217-001-0000 20-16-217-001-0000 20-16-217-001-0000 20-16-112-001-0000 20-16-112-001-0000 20-16-112-001-0000 20-16-112-001-0000 20-16-112-001-0000 20-15-112-003-0000 20-15-112-003-0000 20-15-112-003-0000 20-15-112-003-0000 20-15-112-003-0000 20-15-315-016-0000 | 6558 S STEWART AVE 6066 S STATE ST 420 W 65TH ST 6359 S NORMAL BLVD 6520 S CHAMPLAIN AVE 6035 S DR MARTIN LUTHER KING JR DR 6104 S STEWART AVE 6158 S INGLESIDE AVE 5322 S CARPENTER ST 5231 S CARPENTER ST 5231 S CARPENTER ST 6608 S RHODES AVE 5408 S LOOMIS BLVD 1433 E 65TH PL 6431 S ELIIS AVE 6419 S MARYLAND AVE 6349 S GREENWOOD AVE 6556 S INGLESIDE AVE 6310 S GREENWOOD AVE 134 E 63RD ST 1307 W 51ST ST 5755 S STATE ST 5751 S PRAIRIE AVE 5729 S LA SALLE ST 5801 S PRINCETON AVE 5830 S INDIANA AVE 6125 S INDIANA AVE | Owned by City | | RT-4 C1-2 RT-4 RT-4 RT-4 RT-4 RT-5 RS-3 RM-5 RS-3 RS-3 RT-4 RT-4 RT-4 RT-4 RT-4 RT-4 RT-2 B1-2 B3-2 B1-2 B3-2 B1-2 B3-3 RS-3 RS-3 RS-3 RS-3 RS-3 RS-3 RM-5 RM-5 RM-5 | 20 ENGLEWOOD 20 WASHINGTON PARK 20 ENGLEWOOD 20 ENGLEWOOD 20 WOODLAWN 20 ENGLEWOOD 20 WOODLAWN 20 ENGLEWOOD 20 WOODLAWN 20 NEW CITY 20 NEW CITY 20 WOODLAWN 20 ENGLEWOOD 20 WASHINGTON PARK 20 WASHINGTON PARK 20 WASHINGTON PARK | Partially Verified Partially Verified Verified Verified Unverified Unverified Unverified Unverified Verified Verified Verified Verified Verified Verified Verified Verified Unverified | 9/20/1976 - 5/28/2004 - 6/16/2004 - 3/31/1978 - 1/14/2002 |
| 20-21-120-008-0000 20-21-122-019-0000 20-12-122-019-0000 20-12-114-041-0000 20-21-114-041-0000 20-21-113-002-0000 20-15-401-011-0000 20-16-317-030-0000 20-16-317-030-0000 20-08-417-032-0000 20-08-411-016-0000 20-08-319-021-0000 20-23-210-011-0000 20-23-103-007-0000 20-23-103-007-0000 20-23-103-007-0000 20-23-103-007-0000 20-15-113-018-0000 20-15-117-011-0000 20-16-217-001-0000 20-16-217-001-0000 20-16-217-001-0000 20-16-217-001-0000 20-16-217-001-0000 20-16-217-001-0000 20-16-217-001-0000 20-16-314-005-0000 20-15-314-058-0000 20-15-314-058-0000 20-15-314-058-0000 20-15-314-058-0000 20-15-314-058-0000 20-15-314-058-0000 20-15-314-058-0000 20-15-314-058-0000 20-15-314-058-0000 20-15-313-016-0000 | 6558 S STEWART AVE 6066 S STATE ST 420 W 65TH ST 6359 S NORMAL BLVD 6520 S CHAMPLAIN AVE 6035 D R MARTIN LUTHER KING JR DR 6104 S STEWART AVE 6158 S INGLESIDE AVE 5322 S CARPENTER ST 5231 S CARPENTER ST 5231 S CARPENTER ST 6608 S RHODES AVE 5408 S LOOMIS BLVD 1433 E 65TH PL 6431 S ELLIS AVE 64419 S MARYLAND AVE 6349 S GREENWOOD AVE 6349 S GREENWOOD AVE 1134 E 63RD ST 1307 W 51ST ST 5751 S PRAIRIE AVE 5751 S PRAIRIE AVE 5729 S LA SALLE ST 5801 S PRINCETON AVE 5529 S STEWART AVE 6138 S PRINCETON AVE 5530 S INDIANA AVE 6125 S INDIANA AVE 6125 S INDIANA AVE 6215 S INDIANA AVE 6215 SINDIANA AVE 6215 SINDIANA AVE | Owned by City | | RT-4 C1-2 RT-4 RT-4 RT-4 RT-5 RS-3 RM-5 RS-3 RS-3 RT-4 RM-5 RT-4 RM-5 RT-4 RT-4 RT-4 RT-4 RT-4 RT-2 B3-2 B3-2 B3-2 B3-3 RS-3 RS-3 RS-3 RS-3 RS-3 RS-3 RS-3 R | 20 ENGLEWOOD 20 WASHINGTON PARK 20 ENGLEWOOD 20 ENGLEWOOD 20 ENGLEWOOD 20 WOODLAWN 20 ENGLEWOOD 20 WOODLAWN 20 ENGLEWOOD 20 WOODLAWN 20 NEW CITY 20 WOODLAWN 20 ENGLEWOOD 20 ENGLEWOOD 20 ENGLEWOOD 20 ENGLEWOOD 20 ENGLEWOOD 20 ENGLEWOOD 20 WASHINGTON PARK | Partially Verified Partially Verified Verified Verified Partially Verified Inverified Unverified Unverified Unverified Verified Verified Verified Verified Verified Verified Unverified | 9/20/1976 - 5/28/2004 - 6/16/2004 - 3/31/1978 - 1/14/2002 |
| 20-21-120-008-0000 20-21-122-019-0000 20-21-122-019-0000 20-21-114-041-0000 20-21-114-041-0000 20-21-13-002-0000 20-15-401-011-0000 20-16-317-030-0000 20-16-317-030-0000 20-08-417-032-0000 20-08-411-016-0000 20-22-226-018-0000 20-23-103-001-0000 20-23-103-007-0000 20-23-103-007-0000 20-23-103-007-0000 20-23-103-007-0000 20-23-103-007-0000 20-23-114-038-0000 20-15-113-018-0000 20-16-213-011-0000 20-16-213-011-0000 20-16-213-011-0000 20-16-213-011-0000 20-16-213-011-0000 20-16-213-011-0000 20-16-313-015-0000 20-15-315-016-0000 20-15-315-016-0000 20-15-315-016-0000 20-15-315-016-0000 20-15-124-003-0000 | 6558 S STEWART AVE 6066 S STATE ST 420 W 65TH ST 6359 S NORMAL BLVD 6520 S CHAMPLAIN AVE 6035 D R MARTIN LUTHER KING JR DR 6104 S STEWART AVE 6138 S INGLESIDE AVE 5322 S CARPENTER ST 5231 S CARPENTER ST 5231 S CARPENTER ST 6608 S HOODES AVE 5408 S LOOMIS BLVD 1433 E 65TH PL 6431 S ELLIS AVE 6431 S ELLIS AVE 6439 S RERENWOOD AVE 6349 S GREENWOOD AVE 6349 S GREENWOOD AVE 1334 E 63RD ST 1307 W 51ST ST 5755 S STATE ST 5751 S PRAIRIE AVE 5729 S LA SALLE ST 5801 S PRINCETON AVE 5830 S INDLECTON AVE 5830 S INDLECTON AVE 5830 S INDLANA AVE 6125 S INDLANA AVE 6125 S INDLANA AVE 6217 S INDLANA AVE 5828 S CALUMET AVE 5815 S CALUMET AVE | Owned by City | | RT-4 C1-2 RT-4 RT-4 RT-4 RT-5 RS-3 RS-3 RS-3 RS-3 RS-3 RT-4 RT-4 RT-4 RT-4 RT-4 RT-4 RT-4 RT-4 | 20 ENGLEWOOD 20 WASHINGTON PARK 20 ENGLEWOOD 20 ENGLEWOOD 20 WOODLAWN 20 ENGLEWOOD 20 WOODLAWN 20 ENGLEWOOD 20 WOODLAWN 20 NEW CITY 20 WOODLAWN 20 ENGLEWOOD 20 ENGLEWOOD 20 ENGLEWOOD 20 ENGLEWOOD 20 ENGLEWOOD 20 ENGLEWOOD 20 WASHINGTON PARK | Partially Verified Partially Verified Verified Verified Unverified Unverified Verified Verified Verified Verified Verified Verified Verified Verified Verified Unverified | 9/20/1976 - 5/28/2004 - 6/16/2004 - 3/31/1978 - 1/14/2002 |
| 20-21-120-008-0000 20-21-122-013-0000 20-21-122-013-0000 20-21-114-041-0000 20-21-114-041-0000 20-21-113-002-0000 20-15-401-011-0000 20-16-317-030-0000 20-16-317-030-0000 20-08-417-032-0000 20-08-417-032-0000 20-08-417-032-0000 20-08-319-021-0000 20-23-106-029-0000 20-23-106-029-0000 20-23-106-029-0000 20-23-106-029-0000 20-23-106-029-0000 20-23-106-029-0000 20-23-106-029-0000 20-15-113-018-0000 20-16-113-018-0000 20-16-217-001-0000 20-16-217-001-0000 20-16-217-001-0000 20-16-217-001-0000 20-16-13-012-0000 20-15-13-016-0000 20-15-13-016-0000 20-15-13-016-0000 20-15-315-016-0000 20-15-315-016-0000 20-15-12-03-00000 20-15-12-03-00000 20-15-12-03-00000 20-15-12-03-00000 20-15-12-03-00000 20-15-12-03-00000 20-15-12-03-00000 20-15-12-03-00000 20-15-12-03-00000 20-15-12-03-00000 20-15-12-03-00000 20-15-12-03-00000 20-15-12-03-00000 20-15-12-03-00000 | 6558 S STEWART AVE 6066 S STATE ST 420 W 65TH ST 6359 S NORMAL BLVD 6520 S CHAMPLAIN AVE 6035 S DR MARTIN LUTHER KING JR DR 6104 S STEWART AVE 6158 S INGLESIDE AVE 5322 S CARPENTER ST 5231 S CARPENTER ST 5231 S CARPENTER ST 6608 S RHODES AVE 5408 S LOOMIS BLVD 1433 E 65TH PL 6431 S ELIJS AVE 6419 S MARYLAND AVE 6349 S GREENWOOD AVE 6536 S INGLESIDE AVE 6310 S GREENWOOD AVE 134 E 63RD ST 1307 W 515T ST 5755 S STATE ST 5751 S PRAIRIE AVE 5729 S LA SALLE ST 5801 S PRINCETON AVE 5830 S INDIANA AVE 6125 S INDIANA AVE 6125 S INDIANA AVE 6217 S INDIANA AVE 6217 S INDIANA AVE 6218 S PSILO AVE 5818 S CALUMET AVE 5815 S CALUMET AVE 5815 C SALUET ST | Owned by City | | RT-4 C1-2 RT-4 RT-4 RT-4 RT-7 RT-5 RS-3 RM-5 RS-3 RS-3 RS-3 RT-4 RT-4 RT-4 RT-4 RT-4 RT-4 RT-4 RT-5 RT-1 RT-1 RT-1 RT-1 RT-1 RT-1 RT-1 RT-1 | 20 ENGLEWOOD 20 WASHINGTON PARK 20 ENGLEWOOD 20 ENGLEWOOD 20 ENGLEWOOD 20 WOODLAWN 20 ENGLEWOOD 20 WOODLAWN 20 ENGLEWOOD 20 WOODLAWN 20 NEW CITY 20 NEW CITY 20 WOODLAWN 20 ENGLEWOOD 20 WASHINGTON PARK | Partially Verified Partially Verified Verified Verified Unverified Unverified Unverified Verified Unverified Unverifi | 9/20/1976 - 5/28/2004 - 6/16/2004 - 3/31/1978 - 1/14/2002 |
| 20-21-120-008-0000 20-21-122-019-0000 20-21-124-019-0000 20-21-114-041-0000 20-21-114-041-0000 20-21-113-002-0000 20-15-401-011-0000 20-15-401-011-0000 20-16-317-030-0000 20-18-308-017-0000 20-08-417-032-0000 20-08-417-032-0000 20-08-417-032-0000 20-23-206-011-0000 20-23-106-029-0000 20-23-106-029-0000 20-23-104-0000 20-23-104-0000 20-23-104-0000 20-23-104-0000 20-18-117-030-0000 20-18-117-030-0000 20-18-117-030-0000 20-18-117-030-0000 20-15-117-030-0000 20-16-213-012-0000 20-16-213-012-0000 20-16-213-012-0000 20-16-213-012-0000 20-15-314-058-0000 20-15-314-058-0000 20-15-315-016-0000 20-15-123-016-0000 20-15-123-016-0000 20-15-123-016-0000 20-15-124-003-0000 20-15-124-003-0000 20-15-124-003-0000 20-15-124-003-0000 20-15-124-003-0000 20-15-124-003-0000 20-15-124-003-0000 20-15-124-003-0000 20-15-124-003-0000 20-15-124-003-0000 20-15-124-003-0000 | 6558 S STEWART AVE 6066 S STATE ST 420 W 65TH ST 6359 S NORMAL BLVD 6520 S CHAMPLAIN AVE 6035 D R MARTIN LUTHER KING JR DR 6104 S STEWART AVE 6138 S INGLESIDE AVE 5322 S CARPENTER ST 5231 S CARPENTER ST 5231 S CARPENTER ST 6608 S HOODES AVE 5408 S LOOMIS BLVD 1433 E 65TH PL 6431 S ELLIS AVE 64419 S MARYLAND AVE 6349 S GREENWOOD AVE 6349 S GREENWOOD AVE 1134 E 63RD ST 1307 W 51ST ST 5751 S PRAIRIE AVE 5729 S LA SALLE ST 5801 S PRINCETON AVE 5529 S STEWART AVE 6138 S PRINCETON AVE 5529 S STEWART AVE 6138 S PRINCETON AVE 5529 S STEWART AVE 6125 S INDIANA AVE 6125 S INDIANA AVE 6125 S INDIANA AVE 5215 S CALUMET AVE 5812 S STATE ST 5612 S STATE ST | Owned by City | | RT-4 C1-2 RT-4 RT-4 RT-4 RT-5 RS-3 RM-5 RS-3 RS-3 RT-4 RM-5 RT-4 RM-5 RT-4 RT-4 RT-4 RT-4 RT-4 RT-4 RT-4 RT-4 | 20 ENGLEWOOD 20 WASHINGTON PARK 20 ENGLEWOOD 20 ENGLEWOOD 20 ENGLEWOOD 20 WOODLAWN 20 ENGLEWOOD 20 WOODLAWN 20 ENGLEWOOD 20 WOODLAWN 20 NEW CITY 20 WOODLAWN 20 ENGLEWOOD 20 WASHINGTON PARK | Partially Verified Partially Verified Verified Verified Inverified Unverified Unverified Verified Verified Verified Verified Verified Verified Verified Verified Unverified | 9/20/1976 - 5/28/2004 - 6/16/2004 - 3/31/1978 - 1/14/2002 |
| 20-21-120-008-0000 20-21-122-019-0000 20-21-124-019-0000 20-21-114-041-0000 20-21-114-041-0000 20-21-13-002-0000 20-15-401-011-0000 20-16-317-030-0000 20-16-317-030-0000 20-18-319-03000 20-08-417-032-0000 20-08-411-016-0000 20-22-226-018-0000 20-23-106-029-0000 20-23-106-029-0000 20-23-106-029-0000 20-23-106-039-0000 20-23-114-038-0000 20-23-106-039-0000 20-15-113-018-0000 20-16-213-011-0000 20-16-213-012-0000 20-16-213-012-0000 20-15-131-018-0000 20-15-131-018-0000 20-15-131-018-0000 20-15-315-016-0000 20-15-315-016-0000 20-15-315-016-0000 20-15-315-016-0000 20-15-123-016-0000 20-15-124-003-0000 20-15-124-003-0000 20-15-124-003-0000 20-15-124-003-0000 20-15-124-003-0000 20-15-124-003-0000 20-15-124-003-0000 20-15-124-003-0000 20-15-124-003-0000 20-15-124-003-0000 20-15-124-003-0000 20-15-120-200000 20-15-124-003-0000 20-15-124-003-0000 20-15-120-200000 20-15-120-200000 20-15-120-200000 | 6558 S STEWART AVE 6066 S STATE ST 420 W 65TH ST 6359 S NORMAL BLVD 6520 S CHAMPLAIN AVE 6035 S DR MARTIN LUTHER KING JR DR 6104 S STEWART AVE 6158 S INGLESIDE AVE 5322 S CARPENTER ST 5231 S CARPENTER ST 6608 S R HODES AVE 5408 S LOOMIS BLVD 1433 E 65TH PL 6431 S ELIIS AVE 6419 S MARYLAND AVE 6349 S GREENWOOD AVE 6556 S INGLESIDE AVE 5310 S GREENWOOD AVE 6310 S S STATE ST 5755 S STATE ST 5755 S STATE ST 5751 S PRAIRIE AVE 5729 S LA SALILE ST 5801 S PRINCETON AVE 5820 S INDIANA AVE 6125 S INDIANA AVE 6217 S INDIANA AVE 6217 S INDIANA AVE 6217 S INDIANA AVE 5828 S CALUMET AVE 5842 S STATE ST 6249 S RHODES AVE 5533 S HALSTED ST | Owned by City | | RT-4 C1-2 RT-4 RT-4 RT-4 RT-4 RT-5 RS-3 RS-3 RS-3 RS-3 RT-4 RT-4 RT-4 RT-4 RT-4 RT-4 RT-2 PD 723 PD 723 PD 723 RS-3 RS-3 RS-3 RS-3 RS-3 RS-3 RS-3 RS- | 20 ENGLEWOOD 20 WASHINGTON PARK 20 ENGLEWOOD 20 ENGLEWOOD 20 ENGLEWOOD 20 WOODLAWN 20 WOODLAWN 20 ENGLEWOOD 20 WOODLAWN 20 NEW CITY 20 NEW CITY 20 WOODLAWN 20 NEW CITY 20 WOODLAWN 20 ENGLEWOOD 20 WASHINGTON PARK | Partially Verified Partially Verified Verified Verified Unverified Unverified Verified Verified Verified Verified Verified Verified Verified Verified Verified Unverified Unveri | 9/20/1976 - 5/28/2004 - 6/16/2004 - 3/31/1978 - 1/14/2002 |
| 20-21-120-008-0000 20-21-122-013-0000 20-21-122-013-0000 20-21-114-041-0000 20-21-114-041-0000 20-21-114-041-0000 20-15-401-011-0000 20-16-317-030-0000 20-18-401-011-0000 20-08-417-032-0000 20-08-417-032-0000 20-08-419-032-0000 20-23-106-029-0000 20-23-106-029-0000 20-23-106-029-0000 20-23-106-029-0000 20-23-106-029-0000 20-23-106-029-0000 20-23-106-029-0000 20-23-106-029-0000 20-15-113-018-0000 20-16-113-018-0000 20-16-113-018-0000 20-16-113-018-0000 20-16-113-018-0000 20-16-113-018-0000 20-16-113-018-0000 20-16-113-018-0000 20-16-113-018-0000 20-16-113-018-0000 20-16-113-018-0000 20-16-113-018-0000 20-16-113-018-0000 20-16-113-018-0000 20-16-113-018-0000 20-16-113-018-0000 20-16-113-018-0000 20-16-113-018-0000 20-16-113-018-0000 20-16-113-018-0000 20-16-113-018-0000 20-16-113-018-0000 20-16-113-018-0000 20-16-113-018-0000 20-16-113-018-0000 20-16-113-018-0000 20-16-113-018-0000 20-16-113-018-0000 | 6558 S STEWART AVE 6066 S STATE ST 420 W 65TH ST 6359 S NORMAL BLVD 6520 S CHAMPLAIN AVE 6035 S DR MARTIN LUTHER KING JR DR 6104 S STEWART AVE 6158 S INGLESIDE AVE 5322 S CARPENTER ST 5231 S CARPENTER ST 5231 S CARPENTER ST 6608 S RHODES AVE 5408 S LOOMIS BLVD 1433 E 65TH PL 6431 S ELILS AVE 6419 S MARYLAND AVE 6349 S GREENWOOD AVE 6349 S GREENWOOD AVE 6310 S GREENWOOD AVE 134 E 63RD ST 1307 W SIST ST 5755 S STATE ST 5755 S STATE ST 5755 S STATE ST 5751 S PRAIRIE AVE 529 S STEWART AVE 6318 S PRINCETON AVE 529 S STEWART AVE 6318 S PRINCETON AVE 530 S INDIANA AVE 6217 S INDIANA AVE 6227 S INDIANA AVE 5282 S CALUMET AVE 5842 S STATE ST 6249 S RHODES AVE 5333 S HALSTO ST 5035 S ASHLAND AVE | Owned by City | | RT-4 C1-2 RT-4 RT-4 RT-4 RT-7 RT-9 RT-9 RT-9 RT-9 RT-9 RT-1 RT-1 RT-1 RT-1 RT-1 RT-1 RT-1 RT-1 | 20 ENGLEWOOD 20 WASHINGTON PARK 20 ENGLEWOOD 20 ENGLEWOOD 20 ENGLEWOOD 20 WOODLAWN 20 ENGLEWOOD 20 WOODLAWN 20 ENGLEWOOD 20 WOODLAWN 20 NEW CITY 20 NEW CITY 20 WOODLAWN 20 WASHINGTON PARK 20 | Partially Verified Partially Verified Verified Verified Inverified Unverified Unverified Unverified Verified Verified Verified Verified Verified Verified Verified Verified Unverified | 9/20/1976 - 5/28/2004 - 6/16/2004 - 3/31/1978 - 1/14/2002 |
| 20-21-120-008-0000 20-21-120-018-0000 20-21-121-019-0000 20-21-114-041-0000 20-21-114-041-0000 20-21-13-002-0000 20-15-401-011-0000 20-16-317-030-0000 20-16-317-030-0000 20-08-417-032-0000 20-08-411-016-0000 20-22-226-018-0000 20-08-319-021-0000 20-23-106-029-0000 20-23-106-029-0000 20-23-108-0000 20-23-108-0000 20-23-108-0000 20-23-108-0000 20-23-108-0000 20-23-108-0000 20-23-108-0000 20-23-108-0000 20-18-117-031-0000 20-18-117-031-0000 20-18-117-031-0000 20-18-131-031-0000 20-18-131-031-0000 20-18-131-031-0000 20-18-131-031-0000 20-18-131-031-0000 20-18-131-031-0000 20-18-131-031-0000 20-18-131-031-0000 20-18-131-031-0000 20-18-131-031-0000 20-18-131-031-0000 20-18-131-031-0000 20-18-131-031-0000 20-18-131-031-0000 20-18-131-031-0000 20-18-131-031-0000 20-18-131-031-0000 20-18-131-031-0000 20-18-131-031-0000 20-18-141-030000 20-18-141-030000 20-18-141-030000 20-18-141-030000 20-18-141-030000 20-18-141-030000 20-18-141-030000 20-18-141-030000 20-18-141-030000 20-18-141-030000 20-18-141-030000 20-18-141-030000 | 6558 S STEWART AVE 6066 S STATE ST 420 W 65TH ST 6359 S NORMAL BLVD 6520 S CHAMPLAIN AVE 6035 D R MARTIN LUTHER KING JR DR 6104 S STEWART AVE 6138 S INGLESIDE AVE 5322 S CARPENTER ST 5231 S CARPENTER ST 5231 S CARPENTER ST 6608 S RHODES AVE 5408 S LOOMIS BLVD 1433 E 65TH PL 6431 S ELLIS AVE 64419 S MARYLAND AVE 6349 S GREENWOOD AVE 6349 S GREENWOOD AVE 1134 E 63RD ST 1307 W 51ST ST 5751 S PRAIRIE AVE 5751 S PRAIRIE AVE 5729 S LA SALLE ST 5801 S PRINCETON AVE 5529 S STEWART AVE 6138 S PRINCETON AVE 5529 S STEWART AVE 6125 S INDIANA AVE 6125 S INDIANA AVE 6217 S INDIANA AVE 5815 S CALUMET AVE 5832 S RHODES AVE 5533 S HALSTED ST 5635 S ALSTE ST 5751 S CALUMET AVE 5533 S HALSTED ST 5635 S ALS ALD ST 5751 S CALUMET AVE 5533 S HALSTED ST 5635 S A SHALSTED ST 5635 S AS S HALSTED ST 5635 S AS SHALSTED ST | Owned by City | | RT-4 C1-2 RT-4 RT-4 RT-4 RT-5 RS-3 RM-5 RS-3 RS-3 RT-4 RM-5 RT-4 RM-5 RT-4 RT-4 RT-4 RT-4 RT-4 RT-4 RT-4 RT-5 RS-3 RS-3 RS-3 RS-3 RS-3 RS-3 RS-3 RS-3 | 20 ENGLEWOOD 20 WASHINGTON PARK 20 ENGLEWOOD 20 ENGLEWOOD 20 ENGLEWOOD 20 WOODLAWN 20 ENGLEWOOD 20 WOODLAWN 20 ENGLEWOOD 20 WOODLAWN 20 ENGLEWOOD 20 WOODLAWN 20 ENGLEWOOD 20 WASHINGTON PARK 20 WASHINGTON | Partially Verified Partially Verified Verified Verified Inverified Unverified Unverified Verified Verified Verified Verified Verified Verified Verified Verified Unverified | 9/20/1976 - 5/28/2004 - 6/16/2004 - 3/31/1978 - 1/14/2002 |
| 20-21-120-008-0000 20-21-122-013-0000 20-21-122-013-0000 20-21-114-041-0000 20-21-114-041-0000 20-21-114-041-0000 20-15-401-011-0000 20-16-317-030-0000 20-18-401-011-0000 20-08-417-032-0000 20-08-417-032-0000 20-08-419-032-0000 20-23-106-029-0000 20-23-106-029-0000 20-23-106-029-0000 20-23-106-029-0000 20-23-106-029-0000 20-23-106-029-0000 20-23-106-029-0000 20-23-106-029-0000 20-15-113-018-0000 20-16-113-018-0000 20-16-113-018-0000 20-16-113-018-0000 20-16-113-018-0000 20-16-113-018-0000 20-16-113-018-0000 20-16-113-018-0000 20-16-113-018-0000 20-16-113-018-0000 20-16-113-018-0000 20-16-113-018-0000 20-16-113-018-0000 20-16-113-018-0000 20-16-113-018-0000 20-16-113-018-0000 20-16-113-018-0000 20-16-113-018-0000 20-16-113-018-0000 20-16-113-018-0000 20-16-113-018-0000 20-16-113-018-0000 20-16-113-018-0000 20-16-113-018-0000 20-16-113-018-0000 20-16-113-018-0000 20-16-113-018-0000 20-16-113-018-0000 | 6558 S STEWART AVE 6066 S STATE ST 420 W 65TH ST 6359 S NORMAL BLVD 6520 S CHAMPLAIN AVE 6035 S DR MARTIN LUTHER KING JR DR 6104 S STEWART AVE 6158 S INGLESIDE AVE 5322 S CARPENTER ST 5231 S CARPENTER ST 5231 S CARPENTER ST 6608 S RHODES AVE 5408 S LOOMIS BLVD 1433 E 65TH PL 6431 S ELILS AVE 6419 S MARYLAND AVE 6349 S GREENWOOD AVE 6349 S GREENWOOD AVE 6310 S GREENWOOD AVE 134 E 63RD ST 1307 W SIST ST 5755 S STATE ST 5755 S STATE ST 5755 S STATE ST 5751 S PRAIRIE AVE 529 S STEWART AVE 6318 S PRINCETON AVE 529 S STEWART AVE 6318 S PRINCETON AVE 530 S INDIANA AVE 6217 S INDIANA AVE 6227 S INDIANA AVE 5282 S CALUMET AVE 5842 S STATE ST 6249 S RHODES AVE 5333 S HALSTO ST 5035 S ASHLAND AVE | Owned by City | | RT-4 C1-2 RT-4 RT-4 RT-4 RT-7 RT-9 RT-9 RT-9 RT-9 RT-9 RT-1 RT-1 RT-1 RT-1 RT-1 RT-1 RT-1 RT-1 | 20 ENGLEWOOD 20 WASHINGTON PARK 20 ENGLEWOOD 20 ENGLEWOOD 20 ENGLEWOOD 20 WOODLAWN 20 ENGLEWOOD 20 WOODLAWN 20 ENGLEWOOD 20 WOODLAWN 20 NEW CITY 20 NEW CITY 20 WOODLAWN 20 WASHINGTON PARK 20 | Partially Verified Partially Verified Verified Verified Inverified Unverified Unverified Unverified Verified Verified Verified Verified Verified Verified Verified Verified Unverified | 9/20/1976 - 5/28/2004 - 6/16/2004 - 3/31/1978 - 1/14/2002 |
| 20-21-120-008-0000 20-21-122-019-0000 20-21-124-019-0000 20-21-114-041-0000 20-21-114-041-0000 20-21-13-002-0000 20-15-401-011-0000 20-16-317-030-0000 20-18-319-03000 20-08-417-032-0000 20-08-417-032-0000 20-08-124-032-0000 20-08-125-032-0000 20-23-106-0000 20-23-106-002-0000 20-23-106-002-0000 20-23-106-002-0000 20-23-106-002-0000 20-23-106-002-0000 20-23-106-002-0000 20-23-106-039-0000 20-15-113-018-0000 20-16-213-012-0000 20-16-213-012-0000 20-16-213-012-0000 20-16-213-012-0000 20-16-213-012-0000 20-16-213-012-0000 20-16-213-012-0000 20-16-121-012-0000 20-16-121-012-0000 20-16-121-012-0000 20-16-121-012-0000 20-16-123-016-0000 20-15-131-016-0000 20-16-212-013-0000 20-16-212-013-0000 20-16-212-013-0000 20-16-210-010-0000 20-16-210-010-0000 20-16-210-010-0000 20-16-210-010-0000 20-16-210-010-0000 20-16-210-010-0000 20-16-210-010-0000 20-16-210-010-0000 20-16-210-010-0000 20-08-125-017-0000 20-08-125-017-0000 20-08-125-017-0000 20-08-125-017-0000 20-08-125-017-0000 20-08-125-017-0000 | 6558 S STEWART AVE 6066 S STATE ST 420 W 65TH ST 6359 S NORMAL BLVD 6520 S CHAMPLAIN AVE 6035 S DR MARTIN LUTHER KING JR DR 6104 S STEWART AVE 6158 S INGLESIDE AVE 5322 S CARPENTER ST 5231 S CARPENTER ST 6608 S RHODES AVE 5408 S LOOMIS BLVD 1433 E 65TH PL 6431 S ELILS AVE 6419 S MARYLAND AVE 6349 S GREENWOOD AVE 6536 S INGLESIDE AVE 5310 S GREENWOOD AVE 6310 S S STATE ST 5755 S STATE ST 5755 S STATE ST 5751 S PRAIRIE AVE 5729 S LA SALLE ST 5801 S PRINCETON AVE 5820 S CALUMET AVE 5828 S CALUMET AVE 5828 S CALUMET AVE 5824 S STATE ST 6249 S RHODES AVE 5833 S HALSTED ST 5035 S ASHLAND AVE 5041 S JUSTINE ST 1520 W 515T ST | Owned by City | | RT-4 C1-2 RT-4 RT-4 RT-4 RT-4 RT-5 RS-3 RS-3 RS-3 RS-3 RT-4 RT-4 RT-4 RT-4 RT-4 RT-2 B1-2 B3-2 B3-2 B3-3 RS-3 RS-3 RS-3 RS-3 RS-3 RS-3 RS-3 R | 20 ENGLEWOOD 20 WASHINGTON PARK 20 ENGLEWOOD 20 ENGLEWOOD 20 ENGLEWOOD 20 WOODLAWN 20 WOODLAWN 20 ENGLEWOOD 20 WOODLAWN 20 NEW CITY 20 NEW CITY 20 WOODLAWN 20 OODLAWN 20 WOODLAWN 20 ENGLEWOOD 20 ENGLEWOOD 20 ENGLEWOOD 20 ENGLEWOOD 20 ENGLEWOOD 20 ENGLEWOOD 20 WASHINGTON PARK 20 WOODLAWN 20 ENGLEWOOD 20 NEW CITY 20 NEW CITY 20 NEW CITY | Partially Verified Partially Verified Verified Verified Unverified Unverified Unverified Verified Verified Verified Verified Verified Verified Verified Unverified | 9/20/1976 - 5/28/2004 - 6/16/2004 - 3/31/1978 - 1/14/2002 |
| 20-21-120-008-0000 20-21-122-013-0000 20-12-122-013-0000 20-12-114-041-0000 20-21-114-041-0000 20-12-114-041-0000 20-13-401-011-0000 20-16-317-030-0000 20-18-401-011-0000 20-08-417-032-0000 20-08-417-032-0000 20-08-319-021-0000 20-23-226-018-0000 20-23-106-029-0000 20-23-106-029-0000 20-23-106-029-0000 20-23-106-029-0000 20-23-106-029-0000 20-23-106-029-0000 20-15-113-018-0000 20-16-117-011-0000 20-16-117-011-0000 20-16-117-011-0000 20-16-117-011-0000 20-16-117-011-0000 20-16-117-011-0000 20-16-117-011-0000 20-16-117-011-0000 20-16-117-011-0000 20-16-117-011-0000 20-16-117-011-0000 20-16-117-011-0000 20-16-117-011-0000 20-16-117-011-0000 20-16-117-011-0000 20-16-117-011-0000 20-16-117-011-0000 20-16-117-011-0000 20-16-117-011-0000 20-16-117-011-0000 20-16-117-011-0000 20-16-117-011-0000 20-16-117-011-0000 20-16-117-011-0000 20-16-117-011-0000 20-16-117-011-0000 20-16-117-011-0000 | 6558 S STEWART AVE 6066 S STATE ST 420 W 65TH ST 6359 S NORMAL BLVD 6520 S CHAMPLAIN AVE 6035 S DR MARTIN LUTHER KING JR DR 6104 S STEWART AVE 6158 S INGLESIDE AVE 5322 S CARPENTER ST 5231 S CARPENTER ST 5231 S CARPENTER ST 6608 S RHODES AVE 5408 S LOOMIS BLVD 1433 E 65TH PL 6431 S ELLIS AVE 6419 S MARYLAND AVE 6349 S GREENWOOD AVE 6349 S GREENWOOD AVE 6341 S GREENWOOD AVE 1134 E 63RD ST 1307 W 515T ST 5755 S STATE ST 5755 S STATE ST 5751 S PRAIRIE AVE 529 S S TEWART AVE 6138 S PRINCETON AVE 529 S STEWART AVE 6138 S PRINCETON AVE 529 S STEWART AVE 6125 S INDIANA AVE 6127 S INDIANA AVE 6217 S INDIANA AVE 5828 S CALUMET AVE 5828 S CALUMET AVE 5828 S CALUMET AVE 5829 S RHODES AVE 5335 S HALSTED ST 5035 S ASHLAND AVE 5041 S JUSTINE ST 5053 S ASHLAND AVE 5041 S JUSTINE ST 1520 W 51ST ST 1428 W 50TH ST | Owned by City | | RT-4 C1-2 RT-4 RT-4 RT-4 RT-4 RT-5 RS-3 RM-5 RS-3 RT-4 RT-4 RT-4 RT-4 RT-4 RT-4 RT-2 B1-2 B1-2 B3-2 B1-2 B3-3 RS-3 RS-3 RS-3 RS-3 RS-3 RS-3 RS-3 R | 20 ENGLEWOOD 20 WASHINGTON PARK 20 ENGLEWOOD 20 ENGLEWOOD 20 ENGLEWOOD 20 WOODLAWN 20 ENGLEWOOD 20 WOODLAWN 20 ENGLEWOOD 20 WOODLAWN 20 ENGLEWOOD 20 WOODLAWN 20 WASHINGTON PARK 20 | Partially Verified Partially Verified Verified Verified Unverified Unverified Unverified Verified Unverified | 9/20/1976 - 5/28/2004 - 6/16/2004 - 3/31/1978 - 1/14/2002 |

| 20-08-307-006-0000 | 1209 W 51ST ST | Owned by City - | B3-2 | 20 NEW CITY | Unverified | - |
|---------------------------------------------------------------------------------------------------------------------------------------------------------------------------------------------------------------------------------------|----------------------------------------------------------------------------------------------------------------------------------------------------------------------------------------------------------------------------|-----------------------------------------------------------------------------------------------------------------------------------------------------------------------------------------------------------------------------------------------|--------------------------------------------------------------------------------------|--------------------------------------------------------------------------------------------------------------------------------------------------------------------------------|------------------------------------------------------------------------------------------------------------------------------------------------|--------------|
| 20-08-131-039-0000 | 1218 W 51ST ST | Owned by City - | B3-2 | 20 NEW CITY | Unverified | - |
| 20-08-417-010-0000 | 5321 S ABERDEEN ST | Owned by City - | RS-3 | 20 NEW CITY | Unverified | - |
| 20-15-310-024-0000 20-08-115-001-0000 | 6030 S CALUMET AVE 4801 S ELIZABETH ST | Owned by City - | RM-5 RS-3 | 20 WASHINGTON PARK 20 NEW CITY | Unverified Unverified | - |
| 20-08-115-042-0000 | 4842 S RACINE AVE | Owned by City - Owned by City - | RS-3 | 20 NEW CITY | Unverified | - |
| 20-08-113-042-0000 | 5410 S LOOMIS BLVD | Owned by City - Owned by City - | RT-4 | 20 NEW CITY | Unverified | |
| 20-08-420-010-0000 | 831 W 53RD ST | Owned by City - | RS-3 | 20 NEW CITY | Unverified | _ |
| 20-08-127-039-0000 | 1420 W 51ST ST | Owned by City - | B3-2 | 20 NEW CITY | Unverified | _ |
| 20-08-210-002-0000 | 1058 W 50TH ST | Owned by City - | M1-2 | 20 NEW CITY | Unverified | - |
| 20-08-214-015-0000 | 5039 S RACINE AVE | Owned by City - | RS-3 | 20 NEW CITY | Unverified | |
| 20-08-128-006-0000 | 5015 S LOOMIS BLVD | Owned by City - | RS-3 | 20 NEW CITY | Unverified | |
| 20-08-128-008-0000 | 5019 S LOOMIS BLVD | Owned by City - | RS-3 | 20 NEW CITY | Unverified | - |
| 20-08-426-034-0000 | 1000 W GARFIELD BLVD | Owned by City - | RS-3 | 20 NEW CITY | Unverified | - |
| 20-08-428-014-0000 | 927 W 54TH ST | Owned by City - | RS-3 | 20 NEW CITY | Unverified | - |
| 20-15-107-001-0000 | 5601 S STATE ST | Owned by City - | B1-2 | 20 WASHINGTON PARK | Unverified | |
| 20-08-401-027-0000 | 5106 S ABERDEEN ST | Owned by City - | B3-2 | 20 NEW CITY | Unverified | - |
| 20-08-217-041-0000 | 1014 W 51ST ST | Owned by City - | B3-2 | 20 NEW CITY | Unverified | - |
| 20-08-402-041-0000 | 5148 S CARPENTER ST | Owned by City - | RS-3 B3-2 | 20 NEW CITY | Unverified | - |
| 20-08-128-037-0000 20-09-316-020-0000 | 1358 W 51ST ST 5349 S HALSTED ST | Owned by City - Owned by City - | C1-2 | 20 NEW CITY 20 NEW CITY | Unverified Unverified | - |
| 20-15-302-003-0000 | 5921 S MICHIGAN AVE | Owned by City - | RM-5 | 20 WASHINGTON PARK | Unverified | |
| 20-08-129-027-0000 | 5018 S THROOP ST | Owned by City - | RS-3 | 20 NEW CITY | Unverified | _ |
| 20-15-304-023-0000 | 5908 S CALUMET AVE | Owned by City - | RM-5 | 20 WASHINGTON PARK | Unverified | _ |
| 20-15-307-002-0000 | 6009 S WABASH AVE | Owned by City - | RT-4 | 20 WASHINGTON PARK | Unverified | |
| 20-09-300-016-0000 | 5141 S HALSTED ST | Owned by City - | C1-2 | 20 NEW CITY | Unverified | |
| 20-22-203-001-0000 | 533 E 63RD ST | Owned by City - | B3-3 | 20 WOODLAWN | Unverified | - |
| 20-22-206-028-0000 | 6336 S EVANS AVE | Owned by City - | RT-4 | 20 WOODLAWN | Unverified | - |
| 20-22-213-006-0000 | 6419 S CHAMPLAIN AVE | Owned by City - | RT-4 | 20 WOODLAWN | Unverified | |
| 20-22-213-008-0000 | 6423 S CHAMPLAIN AVE | Owned by City - | RT-4 | 20 WOODLAWN | Unverified | - |
| 20-22-219-023-0000 | 6557 S RHODES AVE | Owned by City - | RT-4 | 20 WOODLAWN | Unverified | - |
| 20-22-222-024-0000 | 6502 S EVANS AVE | Owned by City - | RT-4 | 20 WOODLAWN | Unverified | - |
| 20-22-205-005-0000 | 651 E 63RD ST 512 E 63RD ST | Owned by City - | B3-3 B3-3 | 20 WOODLAWN 20 WOODLAWN | Unverified Unverified | - |
| 20-15-418-033-0000 20-14-311-034-0000 | 1120 E 62ND ST | Owned by City - | RM-5 | 20 WOODLAWN 20 WOODLAWN | Unverified | - |
| 20-14-311-034-0000 | 1419 E 62ND PL | Owned by City - Owned by City Y | B3-3 | 20 WOODLAWN | Unverified | |
| 20-15-312-034-0000 | 6156 S WABASH AVE | Owned by City - | M1-2 | 20 WASHINGTON PARK | Unverified | |
| 20-22-229-041-0000 | 650 E 67TH ST | Owned by City - | B3-2 | 20 WOODLAWN | Unverified | _ |
| 20-16-302-033-0000 | 5932 S STEWART AVE | Owned by City - | RS-3 | 20 ENGLEWOOD | Unverified | - |
| 20-16-303-001-0000 | 525 W 59TH ST | Owned by City - | B3-1 | 20 ENGLEWOOD | Unverified | |
| 20-16-311-003-0000 | 541 W 60TH ST | Owned by City - | RS-3 | 20 ENGLEWOOD | Unverified | |
| 20-22-220-007-0000 | 6523 S ST LAWRENCE AVE | Owned by City - | RT-4 | 20 WOODLAWN | Unverified | |
| 20-21-114-016-0000 | 6447 S EGGLESTON AVE | Owned by City - | RT-4 | 20 ENGLEWOOD | Unverified | - |
| 20-21-113-037-0000 | 453 W 64TH ST | Owned by City - | RT-4 | 20 ENGLEWOOD | Unverified | - |
| 20-21-105-012-0000 | 6339 S PARNELL AVE | Owned by City - | RT-4 | 20 ENGLEWOOD | Unverified | - |
| 20-21-105-029-0000 | 6326 S NORMAL BLVD | Owned by City - | RT-4 | 20 ENGLEWOOD | Unverified | |
| 20-16-317-035-0000 | 6122 S STEWART AVE | Owned by City - | RS-3 | 20 ENGLEWOOD | Unverified | - |
| 20-15-304-016-0000 | 5957 S PRAIRIE AVE | Owned by City - | RM-5 | 20 WASHINGTON PARK | Verified | 12/4/2000 - |
| 20-16-101-077-0000 | 717 W GARFIELD BLVD | Owned by City - | RT-4 | 20 ENGLEWOOD | Verified | 3/10/1986 - |
| 20-08-430-014-0000 | 5438 S HALSTED ST 1429 E 65TH PL | Owned by City - Owned by City - | B3-2 RM-5 | 20 NEW CITY 20 WOODLAWN | Verified Partially Verified | 11/18/2004 - |
| 20-23-220-009-0000 20-23-103-018-0000 | 6441 S MARYLAND AVE | Owned by City - Owned by City - | RT-4 | 20 WOODLAWN 20 WOODLAWN | Partially Verified | |
| 20-23-103-018-0000 | 6413 S MARYLAND AVE | Owned by City - | RT-4 | 20 WOODLAWN | Partially Verified | |
| 20-23-105-053-0000 | 6364 S ELLIS AVE | Owned by City - | RT-4 | 20 WOODLAWN | Partially Verified | |
| 20-23-104-016-0000 | 6359 S DREXEL AVE | Owned by City - | RT-4 | 20 WOODLAWN | Partially Verified | _ |
| 20-23-101-020-0000 | 845 E 64TH ST | Owned by City - | RT-4 | 20 WOODLAWN | Partially Verified | _ |
| 20-23-100-014-0000 | 6340 S MARYLAND AVE | Owned by City - | RM-5 | 20 WOODLAWN | Partially Verified | _ |
| 20-23-101-003-0000 | 6301 S MARYLAND AVE | Owned by City - | B3-3 | 20 WOODLAWN | Partially Verified | |
| 20-16-314-010-0000 | 425 W 60TH PL | Owned by City - | RS-3 | 20 ENGLEWOOD | Partially Verified | |
| 20-16-304-021-0000 | 5953 S PARNELL AVE | Owned by City - | RS-3 | 20 ENGLEWOOD | Partially Verified | - |
| 20-08-305-003-0000 | 1317 W 51ST ST | Owned by City - | B3-2 | 20 NEW CITY | Verified | 10/15/1996 - |
| 20-21-122-010-0000 | 414 W 66TH ST | Owned by City - | RT-4 | 20 ENGLEWOOD | Partially Verified | - |
| 20-21-112-033-0000 | 6442 S NORMAL BLVD | Owned by City - | RT-4 | 20 ENGLEWOOD | Partially Verified | - |
| 20-16-323-017-0000 | 6210 S STEWART AVE | Owned by City - | RS-3 | 20 ENGLEWOOD | Partially Verified | - |
| 20-17-423-059-0000 20-09-309-008-0000 | 805 W 63RD ST 5219 S EMERALD AVE | Owned by City - | C1-2 RS-3 | 20 ENGLEWOOD 20 NEW CITY | Partially Verified Verified | 3/31/1998 - |
| 20-16-317-031-0000 | 6110 S STEWART AVE | Owned by City - Owned by City - | RS-3 | 20 NEW CITY 20 ENGLEWOOD | Partially Verified | 3/31/1998 - |
| 20-16-313-025-0000 | 534 W 61ST ST | Owned by City - | RS-3 | 20 ENGLEWOOD 20 ENGLEWOOD | Partially Verified | |
| 20-22-104-032-0000 | 6642 S WABASH AVE | Owned by City - | RS-3 | 20 GREATER GRAND CROSSING | Verified | 12/11/1999 - |
| 20-08-403-012-0000 | 5117 S CARPENTER ST | Owned by City - | RS-3 | 20 NEW CITY | Verified | 10/19/2004 - |
| 20-16-212-014-0000 | 5710 S LA SALLE ST | Owned by City - | RS-3 | 20 ENGLEWOOD | Verified | 4/23/1987 - |
| 20-08-213-038-0000 | 4942 S HALSTED ST | Owned by City - | M2-2 | 20 NEW CITY | Verified | 12/28/1997 - |
| 20-23-218-008-0000 | 1428 E 65TH PL | Owned by City - | RM-5 | 20 WOODLAWN | Unverified | - |
| 20-23-110-032-0000 | 6442 S MINERVA AVE | Owned by City - | RT-4 | 20 WOODLAWN | Unverified | |
| 20-23-105-001-0000 | 935 E 63RD ST | Owned by City - | PD 723 | 20 WOODLAWN | Unverified | - |
| 20-14-317-031-0000 | 1100 E 63RD ST | Owned by City - | PD 723 | 20 WOODLAWN | Unverified | - |
| 20-14-317-011-0000 | 6243 S GREENWOOD AVE | Owned by City - | RM-5 | 20 WOODLAWN | Unverified | - |
| 20-15-113-029-0000 | 5732 S WABASH AVE | Owned by City - | RT-4 | 20 WASHINGTON PARK | Unverified Unverified | - |
| 20-15-115-030-0000 20-15-118-005-0000 | 5744 S INDIANA AVE 5721 S CALUMET AVE | Owned by City - Owned by City - | RM-5 RM-5 | 20 WASHINGTON PARK 20 WASHINGTON PARK | Unverified | |
| 20-15-403-026-0000 | 6034 S RHODES AVE | Owned by City - | RM-5 | 20 WOODLAWN | Unverified | _ |
| 20-15-404-008-0000 | 6021 S RHODES AVE | Owned by City - | RM-5 | 20 WOODLAWN | Unverified | - |
| 20-16-402-025-0000 | 318 W 60TH ST | Owned by City - | RS-3 | 20 ENGLEWOOD | Unverified | |
| 20-16-405-016-0000 | 5931 S LA SALLE ST | Owned by City - | RS-3 | 20 ENGLEWOOD | Unverified | - |
| 20-16-407-019-0000 | 328 W 60TH PL | Owned by City - | RS-3 | 20 ENGLEWOOD | Unverified | - |
| 20-15-416-026-0000 | 6246 S VERNON AVE | Owned by City - | B3-3 | 20 WOODLAWN | Unverified | - |
| 20-16-112-028-0000 | 5724 S EMERALD AVE | Owned by City - | RS-3 | 20 ENGLEWOOD | Unverified | - |
| 20-16-114-011-0000 | | Owned by City - | RS-3 | 20 ENGLEWOOD | Verified | 12/7/1995 - |
| | 5725 S UNION AVE | | | 20 NEW CITY | Verified | 5/23/1957 - |
| 20-08-101-055-0000 | 5725 S UNION AVE 1511 W 47TH ST | Owned by City - | B3-2 | 20 NEW CITY | | |
| 20-08-101-055-0000 20-08-121-044-0000 | 5725 S UNION AVE 1511 W 47TH ST 4948 S LOOMIS BLVD | Owned by City - Owned by City - | RT-4 | 20 NEW CITY | Unverified | - |
| 20-08-101-055-0000 20-08-121-044-0000 20-08-430-012-0000 | 5725 S UNION AVE 1511 W 47TH ST 4948 S LOOMIS BLVD 5434 S HALSTED ST | Owned by City - Owned by City - Owned by City - | RT-4 B3-2 | 20 NEW CITY | Unverified | |
| 20-08-101-055-0000 20-08-121-044-0000 20-08-430-012-0000 20-15-110-025-0000 | 5725 S UNION AVE 1511 W 47TH ST 4948 S LOOMIS BLVD 5434 S HALSTED ST 5652 S PRAIRIE AVE | Owned by City - Owned by City - Owned by City - Owned by City - | RT-4 B3-2 RM-5 | 20 NEW CITY 20 WASHINGTON PARK | Unverified Unverified | |
| 20-08-101-055-0000 20-08-121-044-0000 20-08-430-012-0000 20-15-110-025-0000 20-08-107-027-0000 | 5725 S UNION AVE 1511 W 47TH ST 4948 S LOOMIS BLVD 5434 S HALSTED ST 5652 S PRAIRIE AVE 4741 S ELIZABETH ST | Owned by City - | RT-4 B3-2 RM-5 RS-3 | 20 NEW CITY 20 WASHINGTON PARK 20 NEW CITY | Unverified Unverified Unverified | |
| 20-08-101-055-0000 20-08-121-044-0000 20-08-430-012-0000 20-15-110-025-0000 20-08-107-027-0000 20-08-414-024-0000 | 5725 S UNION AVE 1511 W 47TH ST 4948 S LOOMIS BLVD 5434 S HALSTED ST 5652 S PRAIRIE AVE | Owned by City - | RT-4 B3-2 RM-5 | 20 NEW CITY 20 WASHINGTON PARK 20 NEW CITY 20 NEW CITY | Unverified Unverified | |
| 20-08-101-055-0000 20-08-121-044-0000 20-08-430-012-0000 20-15-110-025-0000 20-08-107-027-0000 | 5725 S UNION AVE 1511 W 47TH ST 4948 S LOOMIS BLVD 5434 S HALSTED ST 5652 S PRAIRIE AVE 4741 S ELIZABETH ST 5218 S GREEN ST | Owned by City - | RT-4 B3-2 RM-5 RS-3 RS-3 | 20 NEW CITY 20 WASHINGTON PARK 20 NEW CITY | Unverified Unverified Unverified Unverified | |
| 20-08-101-055-0000 20-08-121-044-0000 20-08-430-0112-0000 20-15-110-025-0000 20-08-107-027-0000 20-08-414-024-0000 20-08-414-0000 | 5725 S UNION AVE 1511 W 47TH ST 4948 S LOOMIS BLVD 5434 S HALSTED ST 5652 S PRAIRIE AVE 4741 S ELIZABETH ST 5218 S GREEN ST 4844 S RACINE AVE | Owned by City - | RT-4 B3-2 RM-5 RS-3 RS-3 | 20 NEW CITY 20 WASHINGTON PARK 20 NEW CITY 20 NEW CITY 20 NEW CITY | Unverified Unverified Unverified Unverified Unverified | |
| 20-08-101-055-0000 20-08-121-044-0000 20-08-430-012-0000 20-15-110-025-0000 20-08-107-027-0000 20-08-414-024-0000 20-08-115-043-0000 20-08-115-043-0000 | 5725 S UNION AVE 1511 W 47TH ST 4948 S LOOMIS BLVD 5434 S HALSTED ST 5652 S PRAIRIE AVE 4741 S ELIZABETH ST 5218 S GREEN ST 4844 S RACINE AVE 5430 S BISHOP ST | Owned by City - | RT-4 B3-2 RM-5 RS-3 RS-3 RS-3 RS-3 | 20 NEW CITY 20 WASHINGTON PARK 20 NEW CITY 20 NEW CITY 20 NEW CITY 20 NEW CITY | Unverified Unverified Unverified Unverified Unverified Unverified | |
| 20-08-101-055-0000 20-08-121-044-0000 20-08-430-012-0000 20-15-110-025-0000 20-08-107-027-0000 20-08-414-024-0000 20-08-115-043-0000 20-08-318-027-0000 20-08-20-005-00000 20-08-20-005-00000 20-08-128-030-00000 20-08-128-030-00000 | 5725 S UNION AVE 1511 W 47TH ST 4948 S LOOMIS BLVD 5434 S HALSTED ST 5652 S PRAIRIE AVE 4741 S ELIZABETH ST 5218 S GREEN ST 4844 S RACINE AVE 5430 S BISHOP ST 843 W 53RD ST 5359 S MORGAN ST 5022 S ADA ST | Owned by City | RT-4 B3-2 RM-5 RS-3 RS-3 RS-3 RS-3 RS-3 RS-3 | 20 NEW CITY 20 WASHINGTON PARK 20 NEW CITY | Unverified | |
| 20-08-101-055-0000 20-08-121-044-0000 20-08-430-012-0000 20-15-110-025-0000 20-08-107-027-0000 20-08-115-043-0000 20-08-318-027-0000 20-08-421-010-0000 20-08-421-010-0000 20-08-125-021-00000 20-08-125-021-00000 | 5725 S UNION AVE 1511 W 47TH ST 4948 S LOOMIS BLVD 5434 S HALSTED ST 5652 S PRAIRIE AVE 4741 S ELIZABETH ST 5218 S GREEN ST 4844 S RACINE AVE 5430 S BISHOP ST 843 W 53RD ST 5359 S MORGAN ST 5022 S ADA ST 1128 W 51ST ST | Owned by City | RT-4 B3-2 RM-5 RS-3 RS-3 RS-3 RS-3 RS-3 RS-3 RS-3 RS-3 | 20 NEW CITY 20 WASHINGTON PARK 20 NEW CITY | Unverified | |
| 20-08-101-055-0000 20-08-121-044-0000 20-08-430-012-0000 20-15-110-025-0000 20-08-107-027-0000 20-08-414-024-0000 20-08-115-043-0000 20-08-318-027-0000 20-08-20-005-00000 20-08-20-005-00000 20-08-128-030-00000 20-08-128-030-00000 | 5725 S UNION AVE 1511 W 47TH ST 4948 S LOOMIS BLVD 5434 S HALSTED ST 5652 S PRAIRIE AVE 4741 S ELIZABETH ST 5218 S GREEN ST 4844 S RACINE AVE 5430 S BISHOP ST 843 W 53RD ST 5359 S MORGAN ST 5022 S ADA ST | Owned by City | RT-4 B3-2 RM-5 RS-3 RS-3 RS-3 RS-3 RS-3 RS-3 | 20 NEW CITY 20 WASHINGTON PARK 20 NEW CITY | Unverified | |

| 20-08-400-030-0000 | 5128 S MAY ST | Owned by City | - | RS-3 | 20 NEW CITY | Unverified | - |
|------------------------------------------|---------------------------------------------------------|--------------------------------|---|--------------|------------------------------------------|------------------------------------------|-------------|
| 20-08-401-026-0000 | 5104 S ABERDEEN ST | Owned by City | - | B3-2 | 20 NEW CITY | Unverified | - |
| 20-08-402-022-0000 | 5157 S ABERDEEN ST | Owned by City | - | RS-3 | 20 NEW CITY | Unverified | - |
| 20-08-402-036-0000 | 5136 S CARPENTER ST | Owned by City | - | RS-3 | 20 NEW CITY | Unverified | - |
| 20-08-128-038-0000 | 1356 W 51ST ST | Owned by City | - | B3-2 | 20 NEW CITY | Unverified Unverified | |
| 20-15-124-019-0000 20-15-301-006-0000 | 5816 S DR MARTIN LUTHER KING JR DR 5943 S WABASH AVE | Owned by City Owned by City | - | RM-5 RT-4 | 20 WASHINGTON PARK 20 WASHINGTON PARK | Unverified | - |
| 20-15-105-015-0000 | 216 E 56TH ST | Owned by City | _ | RM-5 | 20 WASHINGTON PARK | Unverified | |
| 20-15-105-018-0000 | 230 E 56TH ST | Owned by City | _ | RM-5 | 20 WASHINGTON PARK | Unverified | |
| 20-08-403-026-0000 | 5151 S CARPENTER ST | Owned by City | _ | RS-3 | 20 NEW CITY | Unverified | = = |
| 20-08-406-039-0000 | 914 W 52ND ST | Owned by City | | RS-3 | 20 NEW CITY | Unverified | |
| 20-08-129-025-0000 | 5014 S THROOP ST | Owned by City | - | RS-3 | 20 NEW CITY | Unverified | - |
| 20-08-130-008-0000 | 5021 S THROOP ST | Owned by City | - | RS-3 | 20 NEW CITY | Unverified | - |
| 20-08-130-046-0000 | 1234 W 51ST ST | Owned by City | - | B3-2 | 20 NEW CITY | Unverified | - |
| 20-09-300-009-0000 | 5123 S HALSTED ST | Owned by City | - | C1-2 | 20 NEW CITY | Unverified | |
| 20-09-318-028-0000 | 6255 S STATE ST | Owned by City | - | C1-2 | 20 WASHINGTON PARK | Unverified | |
| 20-09-300-015-0000 | 5137 S HALSTED ST | Owned by City | - | C1-2 | 20 NEW CITY | Unverified | |
| 20-16-218-038-0000 | 5762 S LA SALLE ST | Owned by City | - | RS-3 | 20 ENGLEWOOD | Verified | 4/20/2005 - |
| 20-22-229-040-0000 | 648 E 67TH ST | Owned by City | - | B3-2 | 20 WOODLAWN | Unverified | - |
| 20-21-204-033-0000 | 6214 S STEWART AVE | Owned by City | - | RS-3 | 20 ENGLEWOOD | Unverified | - |
| 20-22-406-034-0000 | 6746 S COTTAGE GROVE AVE | Owned by City | - | C2-2 | 20 WOODLAWN | Unverified | - |
| 20-22-223-019-0000 | 6549 S EVANS AVE | Owned by City | - | RT-4 | 20 WOODLAWN | Unverified | 2/5/2002 |
| 20-16-219-033-0000 20-08-310-009-0000 | 5849 S LA SALLE ST 5223 S LAFLIN ST | Owned by City Owned by City | - | RS-3 RS-3 | 20 ENGLEWOOD 20 NEW CITY | Verified Unverified | 2/5/2002 - |
| 20-17-207-010-0000 | 5545 S GREEN ST | Owned by City | - | RS-3 | 20 NEW CITY 20 ENGLEWOOD | Unverified | - |
| 20-08-406-017-0000 | 929 W 51ST PL | Owned by City | _ | RS-3 | 20 NEW CITY | Partially Verified | |
| 20-22-105-045-0000 | 6636 S MICHIGAN AVE | Owned by City | _ | RS-3 | 20 GREATER GRAND CROSSING | Partially Verified | |
| 20-08-422-042-0000 | 5350 S HALSTED ST | Owned by City | _ | C1-2 | 20 NEW CITY | Unverified | _ |
| 20-15-310-023-0000 | 6028 S CALUMET AVE | Owned by City | | RM-5 | 20 WASHINGTON PARK | Partially Verified | |
| 20-16-404-015-0000 | 5949 S WENTWORTH AVE | Owned by City | - | C1-1 | 20 ENGLEWOOD | Partially Verified | |
| 20-16-102-066-0000 | 5604 S LOWE AVE | Owned by City | - | RS-3 | 20 ENGLEWOOD | Partially Verified | - |
| 20-08-221-035-0000 | 5042 S HALSTED ST | Owned by City | - | C1-2 | 20 NEW CITY | Partially Verified | - |
| 20-09-112-021-0000 | 723 W 50TH ST | Owned by City | - | RS-3 | 20 NEW CITY | Unverified | = = |
| 20-09-308-030-0000 | 5228 S EMERALD AVE | Owned by City | - | RS-3 | 20 NEW CITY | Unverified | |
| 20-16-218-027-0000 | 145 W 57TH PL | Owned by City | - | RS-3 | 20 ENGLEWOOD | Partially Verified | - |
| 20-16-221-036-0000 | 5800 S STATE ST | Owned by City | - | C1-2 | 20 WASHINGTON PARK | Unverified | - |
| 20-16-101-015-0000 | 5539 S EMERALD AVE | Owned by City | - | RS-3 | 20 ENGLEWOOD | Partially Verified | |
| 20-15-124-007-0000 | 5827 S CALUMET AVE | Owned by City | - | RM-5 | 20 WASHINGTON PARK | Unverified | |
| 20-09-308-037-0000 | 5248 S EMERALD AVE | Owned by City | - | RS-3 | 20 NEW CITY | Unverified | - |
| 20-09-301-021-0000 | 5159 S EMERALD AVE | Owned by City | - | RS-3 | 20 NEW CITY | Unverified | - |
| 20-16-115-018-0000 | 5745 S LOWE AVE | Owned by City | - | RS-3 | 20 ENGLEWOOD | Partially Verified | - |
| 20-15-307-022-0000 | 6022 S WABASH AVE | Owned by City | - | RT-4 | 20 WASHINGTON PARK | Unverified | - |
| 20-08-425-019-0000 | 5404 S CARPENTER ST | Owned by City | - | RS-3 | 20 NEW CITY | Unverified | - |
| 20-08-127-041-0000 | 1414 W 51ST ST | Owned by City | - | B3-2 RS-3 | 20 NEW CITY 20 ENGLEWOOD | Unverified Unverified | - |
| 20-16-218-029-0000 20-08-310-015-0000 | 5738 S LA SALLE ST 5212 S BISHOP ST | Owned by City Owned by City | - | RS-3 | 20 NEW CITY | Partially Verified | - |
| 20-08-426-030-0000 | 1022 W GARFIELD BLVD | Owned by City | | RS-3 | 20 NEW CITY | Partially Verified | |
| 20-16-219-020-0000 | 5815 S LA SALLE ST | Owned by City | _ | RS-3 | 20 ENGLEWOOD | Unverified | |
| 20-09-324-024-0000 | 742 W 54TH PL | Owned by City | | RS-3 | 20 NEW CITY | Unverified | |
| 20-22-402-008-0000 | 6723 S RHODES AVE | Owned by City | - | RS-3 | 20 WOODLAWN | Partially Verified | |
| 20-22-203-045-0000 | 6356 S ST LAWRENCE AVE | Owned by City | - | RT-4 | 20 WOODLAWN | Partially Verified | |
| 20-08-303-034-0000 | 5130 S LOOMIS BLVD | Owned by City | - | RT-4 | 20 NEW CITY | Unverified | - |
| 20-08-405-017-0000 | 817 W 51ST ST | Owned by City | - | B3-2 | 20 NEW CITY | Partially Verified | |
| 20-15-307-009-0000 | 6008 S WABASH AVE | Owned by City | - | RT-4 | 20 WASHINGTON PARK | Unverified | - |
| 20-15-121-009-0000 | 5830 S WABASH AVE | Owned by City | - | RT-4 | 20 WASHINGTON PARK | Partially Verified | |
| 20-16-218-048-0000 | 5826 S LA SALLE ST | Owned by City | - | RS-3 | 20 ENGLEWOOD | Partially Verified | |
| 20-16-121-025-0000 | 5820 S UNION AVE | Owned by City | - | RS-3 | 20 ENGLEWOOD | Partially Verified | |
| 20-09-309-025-0000 | 5200 S UNION AVE | Owned by City | - | RS-3 | 20 NEW CITY | Partially Verified | - |
| 20-15-118-013-0000 | 5700 S DR MARTIN LUTHER KING JR DR | Owned by City | - | RM-5 | 20 WASHINGTON PARK | Partially Verified | |
| 20-22-222-023-0000 | 6500 S EVANS AVE | Owned by City | - | RT-4 | 20 WOODLAWN | Unverified | - |
| 20-08-413-016-0000 20-15-106-025-0000 | 5241 S SANGAMON ST | Owned by City | - | RS-3 | 20 NEW CITY | Unverified | - |
| 20-16-218-028-0000 | 323 E 55TH PL 149 W 57TH PL | Owned by City Owned by City | - | RM-5 RS-3 | 20 WASHINGTON PARK 20 ENGLEWOOD | Partially Verified Partially Verified | - |
| 20-08-302-033-0000 | 5134 S BISHOP ST | Owned by City | | RS-3 | 20 NEW CITY | Unverified | |
| 20-08-416-013-0000 | 5331 S MAY ST | Owned by City | | RS-3 | 20 NEW CITY | Unverified | |
| 20-08-405-028-0000 | 832 W 51ST PL | Owned by City | _ | RS-3 | 20 NEW CITY | Unverified | _ |
| 20-15-404-007-0000 | 6017 S RHODES AVE | Owned by City | | RM-5 | 20 WOODLAWN | Partially Verified | |
| 20-16-407-009-0000 | 333 W 60TH ST | Owned by City | - | RS-3 | 20 ENGLEWOOD | Unverified | |
| 20-16-404-014-0000 | 5945 S WENTWORTH AVE | Owned by City | - | C1-1 | 20 ENGLEWOOD | Partially Verified | - |
| 20-08-407-011-0000 | 829 W 51ST PL | Owned by City | - | RS-3 | 20 NEW CITY | Unverified | - |
| 20-09-308-041-0000 | 5256 S EMERALD AVE | Owned by City | - | RS-3 | 20 NEW CITY | Unverified | - |
| 20-22-401-017-0000 | 6739 S EBERHART AVE | Owned by City | - | RS-3 | 20 WOODLAWN | Unverified | - |
| 20-08-404-019-0000 | 913 W 51ST ST | Owned by City | - | RT-4 | 20 NEW CITY | Unverified | - |
| 20-15-106-018-0000 | 5520 S DR MARTIN LUTHER KING JR DR | Owned by City | - | RM-5 | 20 WASHINGTON PARK | Partially Verified | |
| 20-08-217-042-0000 | 1010 W 51ST ST | Owned by City | - | B3-2 | 20 NEW CITY | Unverified | - |
| 20-15-124-020-0000 | 5820 S DR MARTIN LUTHER KING JR DR | Owned by City | - | RM-5 | 20 WASHINGTON PARK | Partially Verified | - |
| 20-08-124-016-0000 20-16-100-011-0000 | 5037 S ASHLAND AVE 5535 S HALSTED ST | Owned by City Owned by City | - | B3-2 B3-2 | 20 NEW CITY 20 ENGLEWOOD | Unverified Unverified | |
| 20-08-301-030-0000 | 5116 S LAFLIN ST | Owned by City | - | RS-3 | 20 NEW CITY | Partially Verified | - |
| 20-08-416-007-0000 | 5319 S MAY ST | Owned by City | | RS-3 | 20 NEW CITY | Unverified | |
| 20-08-412-030-0000 | 5224 S SANGAMON ST | Owned by City | _ | RS-3 | 20 NEW CITY | Unverified | |
| 20-16-409-008-0000 | 339 W 60TH PL | Owned by City | _ | RS-3 | 20 ENGLEWOOD | Unverified | |
| 20-08-216-006-0000 | 5015 S ABERDEEN ST | Owned by City | _ | RS-3 | 20 NEW CITY | Unverified | _ |
| 20-07-227-044-0000 | 1750 W 51ST ST | Owned by City | - | B3-1 | 20 NEW CITY | Unverified | _ |
| 20-09-308-035-0000 | 5240 S EMERALD AVE | Owned by City | - | RS-3 | 20 NEW CITY | Unverified | - |
| 20-08-317-030-0000 | 5428 S LAFLIN ST | Owned by City | - | RS-3 | 20 NEW CITY | Unverified | - |
| 20-08-407-027-0000 | 832 W 52ND ST | Owned by City | - | RS-3 | 20 NEW CITY | Unverified | - |
| 20-16-102-062-0000 | 5548 S LOWE AVE | Owned by City | - | RS-3 | 20 ENGLEWOOD | Unverified | - |
| 20-08-313-040-0000 | 5340 S LAFLIN ST | Owned by City | - | RS-3 | 20 NEW CITY | Unverified | - |
| 20-15-111-015-0000 | 5628 S CALUMET AVE | Owned by City | - | RM-5 | 20 WASHINGTON PARK | Unverified | - |
| 20-16-400-025-0000 | 312 W 59TH PL | Owned by City | - | RS-3 | 20 ENGLEWOOD | Unverified | - |
| 20-08-219-020-0000 | 854 W 50TH PL | Owned by City | - | RS-3 | 20 NEW CITY | Unverified | - |
| 20-08-426-003-0000 | 5405 S CARPENTER ST | Owned by City | - | RS-3 | 20 NEW CITY | Unverified | - |
| 20-16-221-042-0000 | 5840 S STATE ST | Owned by City | - | C1-2 | 20 WASHINGTON PARK | Unverified | - |
| 20-08-215-008-0000 | 5019 S MAY ST 6024 S WARASH AVE | Owned by City | - | RS-3 | 20 NEW CITY 20 WASHINGTON PARK | Unverified | |
| 20-15-307-023-0000 | 6024 S WABASH AVE | Owned by City | - | RT-4 RS-3 | 20 WASHINGTON PARK 20 NEW CITY | Unverified Partially Verified | |
| 20-08-115-014-0000 20-15-123-022-0000 | 4831 S ELIZABETH ST 5803 S PRAIRIE AVE | Owned by City Owned by City | - | RS-3 B3-3 | 20 NEW CITY 20 WASHINGTON PARK | Partially Verified Partially Verified | |
| 20-08-127-025-0000 | 5016 S LOOMIS BLVD | Owned by City | _ | RT-4 | 20 NEW CITY | Partially Verified | - |
| 20-08-430-016-0000 | 5444 S HALSTED ST | Owned by City | - | B3-2 | 20 NEW CITY | Unverified | _ |
| 20-09-317-030-0000 | 5316 S UNION AVE | Owned by City | - | RS-3 | 20 NEW CITY | Partially Verified | - |
| | | | | | | | |

| 20-08-405-004-0000 | 851 W 51ST ST | Owned by City | - | RS-3 | 20 NEW CITY | Unverified | = | - |
|--------------------|------------------------------------|---------------|---|--------------|---------------------------|--------------------|---|---|
| 20-08-113-023-0000 | 4855 S ADA ST | Owned by City | - | RS-3 | 20 NEW CITY | Unverified | - | - |
| 20-08-216-037-0000 | 1054 W 51ST ST | Owned by City | - | B3-2 | 20 NEW CITY | Partially Verified | - | - |
| 20-23-109-048-0000 | 6468 S UNIVERSITY AVE | Owned by City | - | B1-2 | 20 WOODLAWN | Unverified | - | - |
| 20-08-412-021-0000 | 5200 S SANGAMON ST | Owned by City | - | RS-3 | 20 NEW CITY | Unverified | - | - |
| 20-22-304-015-0000 | 6731 S PRAIRIE AVE | Owned by City | - | RS-3 | 20 GREATER GRAND CROSSING | Partially Verified | _ | _ |
| 20-16-102-018-0000 | 5521 S UNION AVE | Owned by City | _ | RS-3 | 20 ENGLEWOOD | Partially Verified | _ | _ |
| 20-16-221-015-0000 | 5765 S LAFAYETTE AVE | Owned by City | | RS-3 | 20 WASHINGTON PARK | Partially Verified | | |
| | | | - | | | | | - |
| 20-17-215-001-0000 | 813 W 56TH ST | Owned by City | - | B2-3 | 20 ENGLEWOOD | Partially Verified | - | - |
| 20-08-319-006-0000 | 5413 S BISHOP ST | Owned by City | - | RS-3 | 20 NEW CITY | Unverified | - | - |
| 20-08-119-013-0000 | 1352 W 49TH PL | Owned by City | - | RS-3 | 20 NEW CITY | Unverified | - | - |
| 20-08-416-019-0000 | 5349 S MAY ST | Owned by City | - | RS-3 | 20 NEW CITY | Unverified | - | - |
| 20-16-415-007-0000 | 6119 S STEWART AVE | Owned by City | - | RS-3 | 20 ENGLEWOOD | Partially Verified | - | - |
| 20-08-405-024-0000 | 842 W 51ST PL | Owned by City | - | RS-3 | 20 NEW CITY | Partially Verified | - | - |
| 20-08-415-022-0000 | 5357 S RACINE AVE | Owned by City | - | RT-4 | 20 NEW CITY | Unverified | - | - |
| 20-16-219-045-0000 | 5762 S PERRY AVE | Owned by City | _ | M1-1 | 20 WASHINGTON PARK | Partially Verified | - | - |
| 20-16-412-026-0000 | 6073 S LA SALLE ST | Owned by City | _ | RS-3 | 20 ENGLEWOOD | Unverified | _ | _ |
| | | | _ | RT-4 | 20 WOODLAWN | Unverified | | |
| 20-22-223-001-0000 | 6501 S EVANS AVE | Owned by City | - | | | | - | - |
| 20-08-417-001-0000 | 5301 S ABERDEEN ST | Owned by City | - | RS-3 | 20 NEW CITY | Unverified | - | - |
| 20-09-324-015-0000 | 731 W 54TH ST | Owned by City | - | RS-3 | 20 NEW CITY | Unverified | - | - |
| 20-15-402-006-0000 | 6029 S VERNON AVE | Owned by City | - | RM-5 | 20 WOODLAWN | Unverified | - | - |
| 20-15-405-024-0000 | 6042 S CHAMPLAIN AVE | Owned by City | - | RM-5 | 20 WOODLAWN | Partially Verified | - | - |
| 20-16-218-042-0000 | 5808 S LA SALLE ST | Owned by City | - | RS-3 | 20 ENGLEWOOD | Unverified | - | - |
| 20-15-401-025-0000 | 6042 S VERNON AVE | Owned by City | - | RM-5 | 20 WOODLAWN | Partially Verified | - | - |
| 20-22-205-023-0000 | 6312 S LANGLEY AVE | Owned by City | _ | RT-4 | 20 WOODLAWN | Partially Verified | - | - |
| 20-08-417-022-0000 | 5357 S ABERDEEN ST | Owned by City | _ | RS-3 | 20 NEW CITY | Unverified | _ | _ |
| 20-08-122-047-0000 | 1304 W 50TH ST | Owned by City | | RT-4 | 20 NEW CITY | | | |
| | | | - | | | Partially Verified | | - |
| 20-08-428-046-0000 | 5420 S HALSTED ST | Owned by City | - | B3-2 | 20 NEW CITY | Unverified | - | - |
| 20-08-216-028-0000 | 5024 S CARPENTER ST | Owned by City | - | RS-3 | 20 NEW CITY | Unverified | - | - |
| 20-08-310-014-0000 | 5208 S BISHOP ST | Owned by City | - | RS-3 | 20 NEW CITY | Unverified | - | - |
| 20-09-300-021-0000 | 748 W 52ND ST | Owned by City | - | C1-2 | 20 NEW CITY | Partially Verified | - | - |
| 20-16-218-052-0000 | 5836 S LA SALLE ST | Owned by City | - | RS-3 | 20 ENGLEWOOD | Partially Verified | - | - |
| 20-15-113-028-0000 | 5727 S WABASH AVE | Owned by City | - | RT-4 | 20 WASHINGTON PARK | Partially Verified | - | - |
| 20-08-130-010-0000 | 5025 S THROOP ST | Owned by City | _ | RS-3 | 20 NEW CITY | Partially Verified | - | _ |
| 20-08-309-032-0000 | 5224 S LAFLIN ST | Owned by City | _ | RS-3 | 20 NEW CITY | Unverified | _ | _ |
| 20-08-121-024-0000 | 4944 S LOOMIS BLVD | Owned by City | | RT-4 | 20 NEW CITY | Partially Verified | | |
| | | | - | B3-2 | | Unverified | - | - |
| 20-22-401-023-0000 | 6710 S RHODES AVE | Owned by City | - | | 20 WOODLAWN | | - | - |
| 20-16-219-021-0000 | 5817 S LA SALLE ST | Owned by City | - | RS-3 | 20 ENGLEWOOD | Unverified | - | - |
| 20-16-418-003-0000 | 251 W 61ST ST | Owned by City | - | RS-3 | 20 ENGLEWOOD | Unverified | - | - |
| 20-22-215-020-0000 | 6400 S COTTAGE GROVE AVE | Owned by City | - | B3-3 | 20 WOODLAWN | Partially Verified | - | - |
| 20-15-106-020-0000 | 5532 S DR MARTIN LUTHER KING JR DR | Owned by City | - | RM-5 | 20 WASHINGTON PARK | Partially Verified | - | - |
| 20-08-408-043-0000 | 5248 S MAY ST | Owned by City | - | RS-3 | 20 NEW CITY | Unverified | - | - |
| 20-16-114-031-0000 | 5718 S LOWE AVE | Owned by City | - | RS-3 | 20 ENGLEWOOD | Unverified | - | - |
| 20-08-219-012-0000 | 831 W 50TH ST | Owned by City | _ | RS-3 | 20 NEW CITY | Unverified | - | - |
| 20-16-101-048-0000 | 5534 S UNION AVE | Owned by City | _ | RS-3 | 20 ENGLEWOOD | Partially Verified | _ | _ |
| 20-16-121-020-0000 | 5806 S UNION AVE | Owned by City | | RS-3 | 20 ENGLEWOOD | Partially Verified | | |
| | | | - | | | | - | - |
| 20-15-300-015-0000 | 5918 S WABASH AVE | Owned by City | - | RT-4 | 20 WASHINGTON PARK | Unverified | - | - |
| 20-08-420-007-0000 | 839 W 53RD ST | Owned by City | - | RS-3 | 20 NEW CITY | Partially Verified | - | - |
| 20-15-106-021-0000 | 5538 S DR MARTIN LUTHER KING JR DR | Owned by City | - | RM-5 | 20 WASHINGTON PARK | Partially Verified | - | - |
| 20-08-403-021-0000 | 5139 S CARPENTER ST | Owned by City | - | RS-3 | 20 NEW CITY | Unverified | - | - |
| 20-09-324-016-0000 | 729 W 54TH ST | Owned by City | - | RS-3 | 20 NEW CITY | Unverified | - | - |
| 20-08-313-041-0000 | 5344 S LAFLIN ST | Owned by City | - | RS-3 | 20 NEW CITY | Unverified | - | - |
| 20-08-107-029-0000 | 4745 S ELIZABETH ST | Owned by City | - | RS-3 | 20 NEW CITY | Unverified | _ | _ |
| 20-22-401-025-0000 | 6714 S RHODES AVE | Owned by City | _ | RS-3 | 20 WOODLAWN | Unverified | _ | _ |
| 20-08-422-014-0000 | 837 W 53RD PL | Owned by City | | RS-3 | 20 NEW CITY | Partially Verified | | |
| | | | - | | | | | - |
| 20-08-315-007-0000 | 5313 S BISHOP ST | Owned by City | - | RS-3 | 20 NEW CITY | Unverified | - | - |
| 20-09-112-045-0000 | 5022 S UNION AVE | Owned by City | - | RS-3 | 20 NEW CITY | Unverified | - | - |
| 20-15-306-013-0000 | 6039 S STATE ST | Owned by City | - | B1-2 | 20 WASHINGTON PARK | Unverified | - | - |
| 20-09-309-042-0000 | 5244 S UNION AVE | Owned by City | - | RS-3 | 20 NEW CITY | Partially Verified | - | - |
| 20-16-216-053-0000 | 327 W 58TH ST | Owned by City | - | RS-3 | 20 ENGLEWOOD | Partially Verified | - | - |
| 20-22-310-042-0000 | 6848 S CALUMET AVE | Owned by City | - | RS-3 | 20 GREATER GRAND CROSSING | Unverified | - | - |
| 20-08-404-016-0000 | 921 W 51ST ST | Owned by City | - | RT-4 | 20 NEW CITY | Unverified | - | - |
| 20-08-303-033-0000 | 5128 S LOOMIS BLVD | Owned by City | - | RT-4 | 20 NEW CITY | Unverified | - | - |
| 20-08-217-001-0000 | 5003 S CARPENTER ST | Owned by City | _ | RS-3 | 20 NEW CITY | Unverified | - | _ |
| 20-08-405-016-0000 | 819 W 51ST ST | Owned by City | _ | RS-3 | 20 NEW CITY | Unverified | _ | _ |
| 20-15-303-002-0000 | 5903 S INDIANA AVE | | | RM-5 | 20 WASHINGTON PARK | Partially Verified | | |
| | | Owned by City | - | | | | - | - |
| 20-16-405-034-0000 | 31 W 59TH ST | Owned by City | - | C1-2 | 20 WASHINGTON PARK | Unverified | - | - |
| 20-16-101-061-0000 | 5626 S UNION AVE | Owned by City | - | RS-3 | 20 ENGLEWOOD | Unverified | - | - |
| 20-16-100-054-0000 | 5606 S EMERALD AVE | Owned by City | - | RS-3 | 20 ENGLEWOOD | Partially Verified | - | - |
| 20-08-215-015-0000 | 5035 S MAY ST | Owned by City | - | RS-3 | 20 NEW CITY | Unverified | - | - |
| 20-17-207-020-0000 | 5538 S HALSTED ST | Owned by City | - | B3-2 | 20 ENGLEWOOD | Partially Verified | - | - |
| 20-08-428-045-0000 | 5418 S HALSTED ST | Owned by City | - | B3-2 | 20 NEW CITY | Unverified | = | - |
| 20-15-420-001-0000 | 601 E 62ND ST | Owned by City | - | RM-5 | 20 WOODLAWN | Unverified | - | - |
| 20-08-215-004-0000 | 5009 S MAY ST | Owned by City | - | RS-3 | 20 NEW CITY | Unverified | = | - |
| 20-16-404-012-0000 | 5939 S WENTWORTH AVE | Owned by City | - | C1-1 | 20 ENGLEWOOD | Unverified | _ | _ |
| 20-16-404-018-0000 | 5955 S WENTWORTH AVE | Owned by City | _ | C1-1 | 20 ENGLEWOOD | Unverified | - | _ |
| 20-08-220-001-0000 | 5035 S MORGAN ST | Owned by City | - | RS-3 | 20 NEW CITY | Unverified | _ | |
| | | | - | | | | - | - |
| 20-08-127-042-0000 | 1412 W 51ST ST | Owned by City | - | B3-2 | 20 NEW CITY | Unverified | - | - |
| 20-08-412-023-0000 | 5204 S SANGAMON ST | Owned by City | - | RS-3 | 20 NEW CITY | Unverified | - | - |
| 20-08-315-024-0000 | 5347 S BISHOP ST | Owned by City | - | RS-3 | 20 NEW CITY | Partially Verified | - | - |
| 20-16-404-020-0000 | 5902 S LA SALLE ST | Owned by City | - | RS-3 | 20 ENGLEWOOD | Unverified | - | - |
| 20-15-315-059-0000 | 6224 S PRAIRIE AVE | Owned by City | - | RM-5 | 20 WASHINGTON PARK | Partially Verified | - | - |
| 20-22-222-031-0000 | 6518 S EVANS AVE | Owned by City | - | RT-4 | 20 WOODLAWN | Partially Verified | - | - |
| 20-08-411-010-0000 | 5217 S CARPENTER ST | Owned by City | - | RS-3 | 20 NEW CITY | Unverified | - | - |
| 20-16-219-014-0000 | 5801 S LA SALLE ST | Owned by City | _ | RS-3 | 20 ENGLEWOOD | Unverified | - | _ |
| 20-09-300-011-0000 | 5129 S HALSTED ST | Owned by City | _ | C1-2 | 20 NEW CITY | Unverified | _ | _ |
| | | | | C1-2 RM-5 | 20 WASHINGTON PARK | | _ | Ī |
| 20-15-123-003-0000 | 5821 S PRAIRIE AVE | Owned by City | - | | | Partially Verified | - | - |
| 20-08-416-017-0000 | 5343 S MAY ST | Owned by City | - | RS-3 | 20 NEW CITY | Unverified | - | - |
| 20-16-219-029-0000 | 5837 S LA SALLE ST | Owned by City | - | RS-3 | 20 ENGLEWOOD | Unverified | - | - |
| 20-22-202-028-0000 | 6330 S RHODES AVE | Owned by City | - | RT-4 | 20 WOODLAWN | Partially Verified | - | - |
| 20-22-228-027-0000 | 6614 S CHAMPLAIN AVE | Owned by City | - | RT-4 | 20 WOODLAWN | Partially Verified | - | - |
| 20-09-112-012-0000 | 745 W 50TH ST | Owned by City | - | B3-2 | 20 NEW CITY | Unverified | = | - |
| 20-08-409-024-0000 | 5202 S ABERDEEN ST | Owned by City | - | RS-3 | 20 NEW CITY | Unverified | - | - |
| 20-08-410-020-0000 | 5249 S ABERDEEN ST | Owned by City | - | RS-3 | 20 NEW CITY | Unverified | - | - |
| 20-08-430-007-0000 | 825 W 54TH PL | Owned by City | _ | RS-3 | 20 NEW CITY | Unverified | = | _ |
| 20-08-407-007-0000 | 839 W 51ST PL | Owned by City | _ | RS-3 | 20 NEW CITY | Partially Verified | _ | |
| | | | - | | | | - | - |
| 20-16-412-027-0000 | 6075 S LA SALLE ST | Owned by City | - | RS-3 | 20 ENGLEWOOD | Unverified | - | - |
| 20-09-301-023-0000 | 5108 S UNION AVE | Owned by City | - | C1-2 | 20 NEW CITY | Unverified | - | - |
| 20-09-316-027-0000 | 5314 S EMERALD AVE | Owned by City | - | RS-3 | 20 NEW CITY | Unverified | = | - |
| 20-15-306-010-0000 | 6020 S STATE ST | Owned by City | - | C1-2 | 20 WASHINGTON PARK | Partially Verified | - | - |
| | | | | | | University and | | |
| 20-16-219-026-0000 | 5829 S LA SALLE ST | Owned by City | - | RS-3 | 20 ENGLEWOOD | Unverified | - | - |

| 20-08-428-036-0000 | 820 W 54TH PL | Owned by City | - | RS-3 | 20 NEW CITY | Unverified | = | - |
|----------------------------------------------------------------------------------------------------------------------------------------------------------------------------------------------------|----------------------------------------------------------------------------------------------------------------------------------------------------------------------------------|--------------------------------------------------------------------------------------------------------------------------------------|-------------|----------------------------------------------|--------------------------------------------------------------------------------------------------------|------------------------------------------------------------------------------------------------------------------|----------------------------|---|
| 20-08-422-041-0000 | 5346 S HALSTED ST | Owned by City | - | C1-2 | 20 NEW CITY | Partially Verified | - | - |
| 20-08-407-032-0000 | 818 W 52ND ST | Owned by City | - | RS-3 | 20 NEW CITY | Unverified | - | - |
| 20-09-309-032-0000 | 5218 S UNION AVE | Owned by City | - | RS-3 | 20 NEW CITY | Unverified | - | - |
| 20-15-307-011-0000 | 6006 S MICHIGAN AVE | Owned by City | - | RM-5 | 20 WASHINGTON PARK | Unverified | = | - |
| 20-15-121-007-0000 | 5822 S MICHIGAN AVE | Owned by City | - | RM-5 | 20 WASHINGTON PARK | Partially Verified | - | _ |
| 20-08-124-027-0000 | 5004 S JUSTINE ST | Owned by City | _ | RT-4 | 20 NEW CITY | Unverified | _ | _ |
| 20-08-314-024-0000 | 5359 S LAFLIN ST | Owned by City | | RS-3 | 20 NEW CITY | Partially Verified | | |
| 20-08-420-024-0000 | | | - | | 20 NEW CITY | | - | - |
| | 838 W 53RD PL | Owned by City | - | RS-3 | | Unverified | - | - |
| 20-08-426-001-0000 | 5401 S CARPENTER ST | Owned by City | - | RS-3 | 20 NEW CITY | Unverified | - | - |
| 20-08-407-028-0000 | 828 W 52ND ST | Owned by City | - | RS-3 | 20 NEW CITY | Unverified | = | - |
| 20-08-303-030-0000 | 5122 S LOOMIS BLVD | Owned by City | - | RT-4 | 20 NEW CITY | Unverified | - | - |
| 20-08-219-001-0000 | 857 W 50TH ST | Owned by City | - | RS-3 | 20 NEW CITY | Unverified | - | - |
| 20-15-401-024-0000 | 6040 S VERNON AVE | Owned by City | - | RM-5 | 20 WOODLAWN | Partially Verified | = | - |
| 20-09-317-029-0000 | 5314 S UNION AVE | Owned by City | - | RS-3 | 20 NEW CITY | Unverified | - | _ |
| 20-08-427-035-0000 | 910 W 54TH PL | Owned by City | _ | RS-3 | 20 NEW CITY | Unverified | = | _ |
| 20-08-121-020-0000 | 4934 S LOOMIS BLVD | Owned by City | _ | RT-4 | 20 NEW CITY | Unverified | _ | _ |
| 20-08-112-025-0000 | 4859 S LOOMIS BLVD | Owned by City | _ | RS-3 | 20 NEW CITY | Unverified | | |
| | | | - | | | | - | - |
| 20-08-302-025-0000 | 5159 S LAFLIN ST | Owned by City | - | RS-3 | 20 NEW CITY | Unverified | - | - |
| 20-16-219-005-0000 | 5749 S LA SALLE ST | Owned by City | - | RS-3 | 20 ENGLEWOOD | Unverified | - | - |
| 20-08-429-010-0000 | 917 W 54TH PL | Owned by City | - | RS-3 | 20 NEW CITY | Unverified | = | - |
| 20-08-408-032-0000 | 5220 S MAY ST | Owned by City | - | RS-3 | 20 NEW CITY | Unverified | - | - |
| 20-09-318-043-0000 | 5346 S UNION AVE | Owned by City | - | RS-3 | 20 NEW CITY | Partially Verified | - | - |
| 20-16-414-048-0000 | 6048 S STATE ST | Owned by City | - | C1-2 | 20 WASHINGTON PARK | Partially Verified | - | - |
| 20-16-220-030-0000 | 5746 S LAFAYETTE AVE | Owned by City | - | RS-3 | 20 WASHINGTON PARK | Unverified | - | - |
| 20-09-329-024-0000 | 654 W GARFIELD BLVD | Owned by City | - | RS-3 | 20 NEW CITY | Unverified | - | - |
| 20-08-303-019-0000 | 5135 S BISHOP ST | Owned by City | _ | RS-3 | 20 NEW CITY | Unverified | _ | _ |
| 20-08-217-039-0000 | 1020 W 51ST ST | Owned by City | | B3-2 | 20 NEW CITY | Unverified | | |
| | | | | | | | | |
| 20-08-125-006-0000 | 5011 S JUSTINE ST | Owned by City | - | RT-4 | 20 NEW CITY | Unverified | - | - |
| 20-08-318-030-0000 | 5440 S BISHOP ST | Owned by City | - | RS-3 | 20 NEW CITY | Unverified | - | - |
| 20-08-125-034-0000 | 5034 S LAFLIN ST | Owned by City | - | RT-4 | 20 NEW CITY | Partially Verified | = | - |
| 20-09-300-027-0000 | 5114 S EMERALD AVE | Owned by City | - | RS-3 | 20 NEW CITY | Unverified | - | - |
| 20-08-217-008-0000 | 5021 S CARPENTER ST | Owned by City | - | RS-3 | 20 NEW CITY | Unverified | = | - |
| 20-08-310-002-0000 | 5205 S LAFLIN ST | Owned by City | - | RS-3 | 20 NEW CITY | Unverified | - | - |
| 20-22-227-031-0000 | 6614 S ST LAWRENCE AVE | Owned by City | _ | RT-4 | 20 WOODLAWN | Partially Verified | = | _ |
| 20-09-325-017-0000 | 602 W 54TH PL | Owned by City | _ | RS-3 | 20 NEW CITY | Unverified | _ | _ |
| 20-15-100-017-0000 | 5536 S WABASH AVE | Owned by City | | RT-4 | 20 WASHINGTON PARK | Partially Verified | | |
| 20-16-402-002-0000 | | | | RS-3 | 20 ENGLEWOOD | | | |
| | 351 W 59TH PL | Owned by City | - | | | Unverified | - | - |
| 20-16-415-040-0000 | 339 W 61ST ST | Owned by City | - | RS-3 | 20 ENGLEWOOD | Partially Verified | - | - |
| 20-21-205-036-0000 | 6442 S YALE AVE | Owned by City | - | RT-4 | 20 ENGLEWOOD | Partially Verified | - | - |
| 20-08-416-002-0000 | 5307 S MAY ST | Owned by City | - | RS-3 | 20 NEW CITY | Unverified | - | - |
| 20-08-427-014-0000 | 925 W 54TH ST | Owned by City | - | RS-3 | 20 NEW CITY | Unverified | - | - |
| 20-09-112-020-0000 | 725 W 50TH ST | Owned by City | - | RS-3 | 20 NEW CITY | Unverified | = | - |
| 20-16-215-013-0000 | 5700 S STATE ST | Owned by City | - | C1-2 | 20 WASHINGTON PARK | Partially Verified | - | - |
| 20-08-216-019-0000 | 5000 S CARPENTER ST | Owned by City | _ | RS-3 | 20 NEW CITY | Unverified | - | _ |
| 20-08-116-024-0000 | 4912 S JUSTINE ST | Owned by City | _ | RT-4 | 20 NEW CITY | Unverified | _ | _ |
| | | | _ | RS-3 | 20 NEW CITY | Unverified | | |
| 20-08-214-032-0000 | 5024 S MAY ST | Owned by City | - | | | | - | - |
| 20-08-409-042-0000 | 5248 S ABERDEEN ST | Owned by City | - | RS-3 | 20 NEW CITY | Unverified | - | - |
| 20-08-216-016-0000 | 5041 S ABERDEEN ST | Owned by City | - | RS-3 | 20 NEW CITY | Unverified | - | - |
| 20-08-129-033-0000 | 5036 S THROOP ST | Owned by City | - | RS-3 | 20 NEW CITY | Partially Verified | = | - |
| 20-08-406-008-0000 | 5151 S MORGAN ST | Owned by City | - | RS-3 | 20 NEW CITY | Partially Verified | - | - |
| 20-08-216-009-0000 | 5021 S ABERDEEN ST | Owned by City | - | RS-3 | 20 NEW CITY | Unverified | = | - |
| 20-16-220-028-0000 | 5742 S LAFAYETTE AVE | Owned by City | - | RS-3 | 20 WASHINGTON PARK | Unverified | = | - |
| 20-08-130-012-0000 | 5031 S THROOP ST | Owned by City | - | RS-3 | 20 NEW CITY | Unverified | - | _ |
| 20-08-415-027-0000 | 5312 S MAY ST | Owned by City | _ | RS-3 | 20 NEW CITY | Partially Verified | _ | _ |
| 20-08-302-030-0000 | 5128 S BISHOP ST | Owned by City | _ | RS-3 | 20 NEW CITY | Unverified | | |
| | | | - | | | | - | - |
| 20-16-415-025-0000 | 313 W 61ST ST | Owned by City | - | RS-3 | 20 ENGLEWOOD | Unverified | - | - |
| 20-09-317-017-0000 | 5341 S EMERALD AVE | Owned by City | - | RS-3 | 20 NEW CITY | Partially Verified | - | - |
| 20-15-124-024-0000 | 5830 S DR MARTIN LUTHER KING JR DR | Owned by City | - | RM-5 | 20 WASHINGTON PARK | Partially Verified | - | - |
| 20-16-209-012-0000 | 334 W 58TH ST | Owned by City | - | RS-3 | 20 ENGLEWOOD | Unverified | = | - |
| 20-15-124-008-0000 | 5829 S CALUMET AVE | Owned by City | - | RM-5 | 20 WASHINGTON PARK | Unverified | - | - |
| 20-15-117-007-0000 | 5731 S PRAIRIE AVE | Owned by City | - | RM-5 | 20 WASHINGTON PARK | Unverified | - | - |
| 20-08-417-033-0000 | 5324 S CARPENTER ST | Owned by City | - | RS-3 | 20 NEW CITY | Partially Verified | = | - |
| 20-08-216-013-0000 | 5033 S ABERDEEN ST | Owned by City | - | RS-3 | 20 NEW CITY | Unverified | - | - |
| 20-08-422-011-0000 | 843 W 53RD PL | Owned by City | _ | RS-3 | 20 NEW CITY | Partially Verified | = | _ |
| 20-08-408-024-0000 | 5200 S MAY ST | Owned by City | _ | RS-3 | 20 NEW CITY | Unverified | _ | _ |
| 20-08-404-017-0000 | 919 W 51ST ST | Owned by City | | RT-4 | 20 NEW CITY | Unverified | | |
| 20-08-407-020-0000 | | | - | | | | - | - |
| | 850 W 52ND ST | Owned by City | - | RS-3 | 20 NEW CITY | Unverified | - | - |
| 20-16-219-019-0000 | 5813 S LA SALLE ST | Owned by City | - | RS-3 | 20 ENGLEWOOD | Unverified | - | - |
| 20-08-407-008-0000 | 835 W 51ST PL | Owned by City | - | RS-3 | 20 NEW CITY | Partially Verified | - | - |
| 20-15-315-021-0000 | 6242 S INDIANA AVE | Owned by City | - | RM-5 | 20 WASHINGTON PARK | Partially Verified | - | - |
| 20-16-115-022-0000 | 5755 S LOWE AVE | Owned by City | - | RS-3 | 20 ENGLEWOOD | Partially Verified | - | - |
| 20-15-114-007-0000 | 5715 S WABASH AVE | Owned by City | - | RT-4 | 20 WASHINGTON PARK | Unverified | - | - |
| 20-08-302-029-0000 | 5124 S BISHOP ST | Owned by City | - | RS-3 | 20 NEW CITY | Unverified | - | - |
| 20-15-309-018-0000 | 6018 S PRAIRIE AVE | Owned by City | - | RM-5 | 20 WASHINGTON PARK | Partially Verified | - | - |
| 20-08-124-029-0000 | 5010 S JUSTINE ST | Owned by City | - | RT-4 | 20 NEW CITY | Unverified | - | - |
| 20-08-428-031-0000 | 834 W 54TH PL | Owned by City | - | RS-3 | 20 NEW CITY | Unverified | - | - |
| 20-08-407-001-0000 | 857 W 51ST PL | Owned by City | _ | RS-3 | 20 NEW CITY | Unverified | _ | _ |
| 20-22-213-010-0000 | 6427 S CHAMPLAIN AVE | Owned by City | | RT-4 | 20 WOODLAWN | Unverified | | _ |
| | | Owned by City | | | | | | |
| 20-09-301-040-0000 | 5150 S UNION AVE | | - | RS-3 | 20 NEW CITY | Unverified | - | - |
| 20-08-111-003-0000 | 4805 S BISHOP ST | Owned by City | - | RT-4 | 20 NEW CITY | Unverified | - | - |
| 20-08-410-019-0000 | 5247 S ABERDEEN ST | Owned by City | - | RS-3 | 20 NEW CITY | Unverified | - | - |
| 20-08-430-028-0000 | 818 W GARFIELD BLVD | Owned by City | - | B3-2 | 20 NEW CITY | Unverified | - | - |
| 20-15-116-022-0000 | 5740 S PRAIRIE AVE | Owned by City | - | RM-5 | 20 WASHINGTON PARK | Unverified | - | - |
| 20-16-415-033-0000 | 6104 S PRINCETON AVE | Owned by City | - | RS-3 | 20 ENGLEWOOD | Partially Verified | - | - |
| 20-09-112-042-0000 | 5016 S UNION AVE | Owned by City | - | RS-3 | 20 NEW CITY | Unverified | - | - |
| 20-08-217-015-0000 | 5037 S CARPENTER ST | Owned by City | - | RS-3 | 20 NEW CITY | Unverified | _ | _ |
| 20-08-401-029-0000 | 5114 S ABERDEEN ST | Owned by City | _ | RS-3 | 20 NEW CITY | Unverified | _ | _ |
| 20-08-401-029-0000 | 5224 S EMERALD AVE | | - | RS-3 | 20 NEW CITY | Unverified | _ | - |
| | | Owned by City | - | | | | - | - |
| 20-15-304-017-0000 | 5959 S PRAIRIE AVE | Owned by City | - | RM-5 | 20 WASHINGTON PARK | Unverified | - | - |
| 20-16-220-009-0000 | | Owned by City | - | RS-3 | 20 WASHINGTON PARK | Partially Verified | - | - |
| | 5755 S PERRY AVE | | _ | RS-3 | 20 NEW CITY | Unverified | - | - |
| 20-08-214-039-0000 | 5042 S MAY ST | Owned by City | | | | | | |
| | | Owned by City Owned by City | - | RS-3 | 20 NEW CITY | Unverified | - | - |
| 20-08-214-039-0000 | 5042 S MAY ST | | - | RS-3 RS-3 | 20 NEW CITY 20 NEW CITY | Unverified Partially Verified | - | - |
| 20-08-214-039-0000 20-08-402-007-0000 | 5042 S MAY ST 5119 S ABERDEEN ST | Owned by City Owned by City | - | | 20 NEW CITY | Partially Verified | - | - |
| 20-08-214-039-0000 20-08-402-007-0000 20-09-301-043-0000 20-08-429-013-0000 | 5042 S MAY ST 5119 S ABERDEEN ST 5158 S UNION AVE 907 W 54TH PL | Owned by City Owned by City Owned by City | - - - | RS-3 RS-3 | 20 NEW CITY 20 NEW CITY | Partially Verified Partially Verified | - | - |
| 20-08-214-039-0000 20-08-402-007-0000 20-09-301-043-0000 20-08-429-013-0000 20-08-217-037-0000 | 5042 S MAY ST 5119 S ABERDEEN ST 5158 S UNION AVE 907 W 54TH PL 1024 W 51ST ST | Owned by City Owned by City Owned by City Owned by City | - | RS-3 RS-3 B3-2 | 20 NEW CITY 20 NEW CITY 20 NEW CITY | Partially Verified Partially Verified Unverified | - | - |
| 20-08-214-039-0000 20-08-402-007-0000 20-09-301-043-0000 20-08-429-013-0000 20-08-217-037-0000 20-09-308-034-0000 | 5042 S MAY ST 5119 S ABERDEEN ST 5158 S UNION AVE 907 W 54TH PL 1024 W 515T ST 5338 S EMERALD AVE | Owned by City Owned by City Owned by City Owned by City Owned by City | - - | RS-3 RS-3 B3-2 RS-3 | 20 NEW CITY 20 NEW CITY 20 NEW CITY 20 NEW CITY | Partially Verified Partially Verified Unverified Partially Verified | - | - |
| 20-08-214-039-0000 20-08-402-007-0000 20-09-301-043-0000 20-08-429-013-0000 20-08-217-037-0000 20-09-308-034-0000 20-15-304-024-0000 | 5042 S MAY ST 5119 S ABERDEEN ST 5158 S UNION AVE 907 W 54TH PL 1024 W 515T ST 5338 S EMERALD AVE 5913 S CALUMET AVE | Owned by City Owned by City Owned by City Owned by City Owned by City Owned by City | - - | RS-3 RS-3 B3-2 RS-3 RM-5 | 20 NEW CITY 20 WASHINGTON PARK | Partially Verified Partially Verified Unverified Partially Verified Partially Verified | - - - - - | - |
| 20-08-214-039-0000 20-08-402-007-0000 20-09-301-043-0000 20-08-429-013-0000 20-08-217-037-0000 20-09-308-034-0000 20-15-304-024-0000 20-09-316-036-0000 | 5042 S MAY ST 5119 S ABERDEEN ST 5158 S UNION AVE 907 W 54TH PL 1024 W 51ST ST 5338 S EMERALD AVE 5913 S CALUMET AVE 5338 S EMERALD AVE | Owned by City | - - | RS-3 RS-3 B3-2 RS-3 RM-5 RS-3 | 20 NEW CITY 20 NEW CITY 20 NEW CITY 20 NEW CITY 20 WASHINGTON PARK 20 NEW CITY | Partially Verified Partially Verified Unverified Partially Verified Partially Verified Unverified | - - - - - - | - |
| 20-08-214-039-0000 20-08-402-007-0000 20-09-301-043-0000 20-08-217-037-0000 20-08-217-037-0000 20-09-308-034-0000 20-15-304-024-0000 20-09-316-036-0000 20-08-318-002-0000 | 5042 S MAY ST 5119 S ABERDEEN ST 5158 S UNION AVE 907 W 54TH PL 1024 W 51ST ST 5338 S EMERALD AVE 5913 S CALUMET AVE 5338 S EMERALD AVE 5405 S LAFLIN ST | Owned by City Owned by City | - - | RS-3 RS-3 B3-2 RS-3 RM-5 RS-3 | 20 NEW CITY 20 WASHINGTON PARK 20 NEW CITY 20 NEW CITY | Partially Verified Partially Verified Unverified Partially Verified Partially Verified Unverified Unverified | - | - |
| 20-08-214-039-0000 20-08-402-007-0000 20-09-301-043-0000 20-08-429-013-0000 20-08-217-037-0000 20-09-308-034-0000 20-15-304-024-0000 20-09-316-036-0000 | 5042 S MAY ST 5119 S ABERDEEN ST 5158 S UNION AVE 907 W 54TH PL 1024 W 51ST ST 5338 S EMERALD AVE 5913 S CALUMET AVE 5338 S EMERALD AVE | Owned by City | - - | RS-3 RS-3 B3-2 RS-3 RM-5 RS-3 | 20 NEW CITY 20 NEW CITY 20 NEW CITY 20 NEW CITY 20 WASHINGTON PARK 20 NEW CITY | Partially Verified Partially Verified Unverified Partially Verified Partially Verified Unverified | - | - |

| 20-08-426-002-0000 | | | | | | | |
|-------------------------------------------------------------------------------------------------------------------------------------------------------------------------------------------------------------------------------------------------------------------------------------------------------------------------------------------------------------------------------------------------------------------------------------------------------------------------------------------------------------------------------------------------------------------------------------------------------------------------------------------------------------------------------------------------------------------------------------------------------------------------------------------------------------------------------------------------------------------------------------------------------------------------------------------------------------------------------------------------------------------------------------------------------------------|---------------------------------------------------------------------------------------------------------------------------------------------------------------------------------------------------------------------------------------------------------------------------------------------------------------------------------------------------------------------------------------------------------------------------------------------------------------------------------------------------------------------------------------------------------------------------------------------------------------------------------------------------------------------------------------------------------------------------------------------------------------------------------------------------------------------------------------------------------------------------------------------------|-------------------------------------------------------------------------------------------------------------------------------------------------------------------------------------------------------------------------------------------------------------------------------------------------------------------------------------------------------------------------------------------------------------------------------------------------------------------------------------------------------------------------------------------------------------------------------------------------------------------------------------------------------------------------------------------------------------------------------------------------------------------------------------------------------------------------------------------------------------------------------------------------------------------------------------------------------------------------------------------------------------------------------------------------------------------------------------------------------------------------------------------------------------------------------------------------------------------------------------------------------------------|----------------------------------------------------------------------------------------------------------------------------------------------------------------------|--------------------------------------------------------------------------------------------------------------------------------------------------------------------------------------------------------------------------------------------------------------------------------------------------------------------------------------------------------------------------------------------------------------------------------------------------------------------------------------------------------------------------------------------------------------------------------------------------------------------------------------------------------------------------------------------------------------------------------------------------------------------------------------------------------------------------------------------------------------------------------------------------------------------------------------------------------------------------------------------------------------------------------------------------------------------------------------------------------------------------------------------------------------------------------------------------------------------------------------------------------------------------------------------------------------------------------------------------------------------------------------------------------------------------------------------------------------------------------------------------------------------------------------------------------------------------------------------------------------------------------------------------------------------------------------------------------------------------------------------------------------------------------------------------------------------------------------------------------------------------------------------------------------------------------------------------------------------------------------------------------------------------------------------------------------------------------------------------------------------------------|---------------------------------------------------------------------------------------------------------------------------------------------------------------------------------------------------------------------------------------------------------------------------------------------------------------------------------------------------------------------------------------------------------------------------------------------------------------------------------------------------------------------------------------------------------------------------------------------------------------------------------------------------------------------------------------------------------------------------------------------------|---|---|
| | 5403 S CARPENTER ST | Owned by City - | RS-3 | 20 NEW CITY | Unverified | - | - |
| 20-16-409-018-0000 | 340 W 61ST ST | Owned by City - | RS-3 | 20 ENGLEWOOD | Unverified | - | - |
| 20-16-411-035-0000 | 6050 S LA SALLE ST | Owned by City - | RS-3 | 20 ENGLEWOOD | Partially Verified | - | - |
| 20-16-209-013-0000 | 332 W 58TH ST | Owned by City - | RS-3 | 20 ENGLEWOOD | Unverified | - | - |
| 20-16-221-001-0000 | 5729 S LAFAYETTE AVE | Owned by City - | RS-3 | 20 WASHINGTON PARK | Partially Verified | - | - |
| 20-08-301-037-0000 | 5132 S LAFLIN ST | Owned by City - | RS-3 | 20 NEW CITY | Unverified | - | - |
| 20-08-313-039-0000 | 5338 S LAFLIN ST | Owned by City - | RS-3 | 20 NEW CITY | Unverified | - | - |
| 20-16-409-023-0000 | 328 W 61ST ST | Owned by City - | RS-3 | 20 ENGLEWOOD | Unverified | - | - |
| 20-08-404-008-0000 | 941 W 51ST ST | Owned by City - | RT-4 | 20 NEW CITY | Unverified | - | - |
| 20-16-219-013-0000 | 5769 S LA SALLE ST | Owned by City - | RS-3 | 20 ENGLEWOOD | Unverified | - | - |
| 20-09-112-007-0000 | 5013 S HALSTED ST | Owned by City - | B3-2 | 20 NEW CITY | Unverified | - | - |
| 20-08-303-015-0000 | 5125 S BISHOP ST | Owned by City - | RS-3 | 20 NEW CITY | Unverified | = | - |
| 20-22-229-022-0000 | 6610 S LANGLEY AVE | Owned by City - | RT-4 | 20 WOODLAWN | Partially Verified | = | - |
| 20-08-302-034-0000 | 5136 S BISHOP ST | Owned by City - | RS-3 | 20 NEW CITY | Unverified | - | - |
| 20-08-216-030-0000 | 5028 S CARPENTER ST | Owned by City - | RS-3 | 20 NEW CITY | Unverified | = | - |
| 20-16-409-034-0000 | 355 W 60TH PL | Owned by City - | RS-3 | 20 ENGLEWOOD | Unverified | - | - |
| 20-16-209-011-0000 | 336 W 58TH ST | Owned by City - | RS-3 | 20 ENGLEWOOD | Unverified | = | - |
| 20-16-220-010-0000 | 5757 S PERRY AVE | Owned by City - | RS-3 | 20 WASHINGTON PARK | Partially Verified | - | - |
| 20-16-218-041-0000 | 5800 S LA SALLE ST | Owned by City - | RS-3 | 20 ENGLEWOOD | Unverified | - | - |
| 20-22-402-007-0000 | 6721 S RHODES AVE | Owned by City - | RS-3 | 20 WOODLAWN | Partially Verified | - | - |
| 20-08-428-047-0000 | 5422 S HALSTED ST | Owned by City - | B3-2 | 20 NEW CITY | Unverified | - | - |
| 20-09-324-020-0000 | 721 W 54TH ST | Owned by City - | RS-3 | 20 NEW CITY | Unverified | - | - |
| 20-15-122-026-0000 | 5819 S PRAIRIE AVE | Owned by City - | RM-5 | 20 WASHINGTON PARK | Partially Verified | - | - |
| 20-16-218-047-0000 | 5824 S LA SALLE ST | Owned by City - | RS-3 | 20 ENGLEWOOD | Partially Verified | - | - |
| 20-08-417-006-0000 | 5313 S ABERDEEN ST | Owned by City - | RS-3 | 20 NEW CITY | Unverified | - | - |
| 20-08-319-007-0000 | 5417 S BISHOP ST | Owned by City - | RS-3 | 20 NEW CITY | Unverified | - | - |
| 20-08-419-013-0000 | 935 W 53RD ST | Owned by City - | RS-3 | 20 NEW CITY | Unverified | - | - |
| 20-08-422-027-0000 | 836 W 54TH ST | Owned by City - | RS-3 | 20 NEW CITY | Unverified | - | - |
| 20-16-405-013-0000 | 5925 S LA SALLE ST | Owned by City - | RS-3 | 20 ENGLEWOOD | Partially Verified | - | - |
| 20-09-316-009-0000 | 5323 S HALSTED ST | Owned by City - | C1-2 | 20 NEW CITY | Partially Verified | - | - |
| 20-15-306-020-0000 | 6004 S WABASH AVE | Owned by City - | RT-4 | 20 WASHINGTON PARK | Unverified | - | - |
| 20-08-216-043-0000 | 1042 W 51ST ST | Owned by City - | B3-2 | 20 NEW CITY | Unverified | - | - |
| 20-22-223-028-0000 | 6518 S COTTAGE GROVE AVE | Owned by City - | C1-2 | 20 WOODLAWN | Partially Verified | - | - |
| 20-16-221-028-0000 | 18 W 59TH ST | Owned by City - | RS-3 | 20 WASHINGTON PARK | Unverified | - | - |
| 20-16-102-080-0000 | 5640 S LOWE AVE | Owned by City - | RS-3 | 20 ENGLEWOOD | Unverified | - | - |
| 20-08-410-042-0000 | 5254 S CARPENTER ST | Owned by City - | RS-3 | 20 NEW CITY | Unverified | - | - |
| 20-08-215-007-0000 | 5017 S MAY ST | Owned by City - | RS-3 | 20 NEW CITY | Unverified | - | - |
| 20-08-430-010-0000 | 815 W 54TH PL | Owned by City - | RS-3 | 20 NEW CITY | Unverified | - | - |
| 20-22-222-028-0000 | 6512 S EVANS AVE 5252 S ABERDEEN ST | Owned by City - | RT-4 | 20 WOODLAWN | Partially Verified | - | - |
| 20-08-409-044-0000 | 359 W GARFIELD BLVD | Owned by City - | RS-3 | 20 NEW CITY | Unverified Unverified | - | - |
| 20-16-200-053-0000 20-08-215-037-0000 | | Owned by City - | RT-4 | 20 ENGLEWOOD | | - | - |
| | 5034 S ABERDEEN ST 5716 S WABASH AVE | Owned by City - | RS-3 RT-4 | 20 NEW CITY 20 WASHINGTON PARK | Partially Verified | - | - |
| 20-15-113-024-0000 20-08-215-003-0000 | 5007 S MAY ST | Owned by City - Owned by City - | RS-3 | 20 NEW CITY | Unverified Unverified | - | - |
| 20-16-102-081-0000 | 5642 S LOWE AVE | Owned by City - | RS-3 | 20 ENGLEWOOD | Unverified | | - |
| 20-08-121-047-0000 | 4954 S LOOMIS BLVD | Owned by City - | RT-4 | 20 NEW CITY | Unverified | | - |
| 20-08-422-022-0000 | 817 W 53RD PL | Owned by City - | RS-3 | 20 NEW CITY | Partially Verified | _ | |
| 20-09-324-023-0000 | 744 W 54TH PL | Owned by City - | RS-3 | 20 NEW CITY | Unverified | _ | _ |
| 20-08-214-037-0000 | 5034 S MAY ST | Owned by City - | RS-3 | 20 NEW CITY | Unverified | - | _ |
| 20-08-303-013-0000 | 5121 S BISHOP ST | Owned by City - | RS-3 | 20 NEW CITY | Unverified | - | - |
| 20-15-111-001-0000 | 5830 S WABASH AVE | Owned by City - | RT-4 | 20 WASHINGTON PARK | Partially Verified | - | - |
| 20-08-128-023-0000 | 5008 S ADA ST | Owned by City - | RS-3 | 20 NEW CITY | Unverified | - | - |
| 20-22-205-002-0000 | 639 E 63RD ST | Owned by City - | B3-3 | 20 WOODLAWN | Partially Verified | - | - |
| 20-22-403-001-0000 | 638 E 67TH ST | Owned by City - | RT-4 | 20 WOODLAWN | Partially Verified | - | - |
| 20-16-101-004-0000 | 703 W GARFIELD BLVD | Owned by City - | RT-4 | 20 ENGLEWOOD | Unverified | - | - |
| 20-16-219-017-0000 | 5807 S LA SALLE ST | Owned by City - | RS-3 | 20 ENGLEWOOD | Unverified | - | - |
| 20-08-122-033-0000 | 1340 W 50TH ST | Owned by City - | RT-4 | 20 NEW CITY | Unverified | - | - |
| 20-08-410-033-0000 | 5220 S CARPENTER ST | Owned by City - | RS-3 | 20 NEW CITY | Unverified | - | - |
| 20-08-405-012-0000 | 831 W 51ST ST | Owned by City - | RS-3 | 20 NEW CITY | Unverified | - | - |
| 20-09-112-004-0000 | 5007 S HALSTED ST | Owned by City - | B3-2 | 20 NEW CITY | Unverified | = | - |
| 20-08-214-041-0000 | 5046 S MAY ST | Owned by City - | RS-3 | 20 NEW CITY | Unverified | = | - |
| | 022 W F2DD CT | Owned by City - | RS-3 | 20 NEW CITY | Unverified | | _ |
| 20-08-419-014-0000 | 933 W 53RD ST | O Willed by City | | | | - | |
| 20-08-419-014-0000 20-08-405-009-0000 | 837 W 51ST ST | Owned by City - | RS-3 | 20 NEW CITY | Unverified | - | - |
| 20-08-405-009-0000 20-08-123-029-0000 | 837 W 51ST ST 1236 W 50TH ST | Owned by City - Owned by City - | RS-3 RS-3 | 20 NEW CITY 20 NEW CITY | Unverified | - | - |
| 20-08-405-009-0000 | 837 W 51ST ST 1236 W 50TH ST 6113 S STEWART AVE | Owned by City - | RS-3 | 20 NEW CITY | Unverified Partially Verified | - | - |
| 20-08-405-009-0000 20-08-123-029-0000 20-16-415-006-0000 20-08-125-045-0000 | 837 W 51ST ST 1236 W 50TH ST 6113 S STEWART AVE 1506 W 51ST ST | Owned by City - Owned by City - Owned by City - Owned by City - | RS-3 RS-3 RS-3 B3-2 | 20 NEW CITY 20 NEW CITY 20 ENGLEWOOD 20 NEW CITY | Unverified Partially Verified Unverified | - | - |
| 20-08-405-009-0000 20-08-123-029-0000 20-16-415-006-0000 20-08-125-045-0000 20-08-414-048-0000 | 837 W 51ST ST 1236 W 50TH ST 6113 S STEWART AVE 1506 W 51ST ST 5241 S GREEN ST | Owned by City - | RS-3 RS-3 RS-3 B3-2 RS-3 | 20 NEW CITY 20 NEW CITY 20 ENGLEWOOD 20 NEW CITY 20 NEW CITY | Unverified Partially Verified Unverified Unverified | - | - |
| 20-08-405-009-0000 20-08-123-029-0000 20-16-415-006-0000 20-08-125-045-0000 20-08-414-048-0000 20-22-402-016-0000 | 837 W 51ST ST 1236 W 50TH ST 6113 S STEWART AVE 1506 W 51ST ST 5241 S GREEN ST 6747 S RHODES AVE | Owned by City - | RS-3 RS-3 RS-3 B3-2 RS-3 | 20 NEW CITY 20 NEW CITY 20 ENGLEWOOD 20 NEW CITY 20 NEW CITY 20 WOODLAWN | Unverified Partially Verified Unverified Unverified Unverified | | - |
| 20-08-405-009-0000 20-08-123-029-0000 20-16-415-006-0000 20-08-125-045-0000 20-08-414-048-0000 20-22-402-016-0000 20-22-30-044-0000 | 837 W 51ST ST 1236 W 50TH ST 6113 S STEWART AVE 1506 W 51ST ST 5241 S GREEN ST 6747 S RHODES AVE 6648 S EVANS AVE | Owned by City - | RS-3 RS-3 RS-3 B3-2 RS-3 RS-3 B3-2 | 20 NEW CITY 20 NEW CITY 20 ENGLEWOOD 20 NEW CITY 20 NEW CITY 20 WOODLAWN 20 WOODLAWN | Unverified Partially Verified Unverified Unverified Unverified Unverified Unverified | | - |
| 20-08-405-009-0000 20-08-123-029-0000 20-16-415-006-0000 20-08-125-045-0000 20-08-144-048-0000 20-22-402-016-0000 20-22-30-044-0000 20-22-3109-027-0000 | 837 W 51ST ST 1236 W 50TH ST 6113 S STEWART AVE 1506 W 51ST ST 5241 S GREEN ST 6747 S RHODES AVE 6648 S EVANS AVE 6468 S UNIVERSITY AVE | Owned by City - | RS-3 RS-3 RS-3 B3-2 RS-3 RS-3 B3-2 B1-2 | 20 NEW CITY 20 NEW CITY 20 ENGLEWOOD 20 NEW CITY 20 NEW CITY 20 NEW CITY 20 WOODLAWN 20 WOODLAWN 20 WOODLAWN | Unverified Partially Verified Unverified Unverified Unverified Unverified Unverified Unverified | | - |
| 20-08-405-009-0000 20-08-123-029-0000 20-08-125-065-0000 20-08-125-045-0000 20-08-414-048-0000 20-22-402-016-0000 20-22-230-044-0000 20-23-109-027-0000 20-08-408-030-0000 | 837 W 51ST ST 1236 W 50TH ST 6113 S STEWART AVE 1506 W 51ST ST 5241 S GREEN ST 6747 S RHODES AVE 6648 S EVANS AVE 6648 S UNIVERSITY AVE 5214 S MAY ST | Owned by City | RS-3 RS-3 RS-3 B3-2 RS-3 RS-3 B3-2 B1-2 RS-3 | 20 NEW CITY 20 NEW CITY 20 ENGLEWOOD 20 NEW CITY 20 NEW CITY 20 WOODLAWN 20 WOODLAWN 20 WOODLAWN 20 WOODLAWN 20 NEW CITY | Unverified Partially Verified Unverified Unverified Unverified Unverified Unverified Unverified Unverified | | - |
| 20-08-405-009-0000 20-08-123-029-0000 20-08-125-005-0000 20-08-125-045-0000 20-08-414-048-0000 20-22-422-016-0000 20-22-30-044-0000 20-23-109-027-0000 20-08-408-030-0000 20-16-216-018-0000 | 837 W 51ST ST 1236 W 50TH ST 6113 S STEWART AVE 1506 W 51ST ST 5241 S GREEN ST 6747 S RHODES AVE 6648 S EVANS AVE 6648 S UNIVERSITY AVE 5214 S MAY ST 315 W 58TH ST | Owned by City | RS-3 RS-3 RS-3 B3-2 RS-3 RS-3 B3-2 B1-2 RS-3 RS-3 | 20 NEW CITY 20 NEW CITY 20 ENGLEWOOD 20 NEW CITY 20 NEW CITY 20 WOODLAWN 20 WOODLAWN 20 WOODLAWN 20 NEW CITY 20 NEW CITY 20 ENGLEWOOD | Unverified Partially Verified Unverified Unverified Unverified Unverified Unverified Unverified Unverified | | - |
| 20-08-405-009-0000 20-08-123-029-0000 20-08-125-005-0000 20-08-125-045-0000 20-08-414-048-0000 20-22-402-016-0000 20-22-3109-027-0000 20-08-408-030-0000 20-16-216-018-0000 20-08-422-043-0000 | 837 W 51ST ST 1236 W 50TH ST 6113 S STEWART AVE 1506 W 51ST ST 5241 S GREEN ST 6747 S RHODES AVE 6648 S EVANS AVE 6468 S UNIVERSITY AVE 5214 S MAY ST 315 W 58TH ST 5332 S HALSTED ST | Owned by City | RS-3 RS-3 RS-3 B3-2 RS-3 RS-3 B3-2 B1-2 RS-3 RS-3 C1-2 | 20 NEW CITY 20 NEW CITY 20 ENGLEWOOD 20 NEW CITY 20 NEW CITY 20 NEW CITY 20 WOODLAWN 20 WOODLAWN 20 WOODLAWN 20 NEW CITY 20 ENGLEWOOD 20 NEW CITY | Unverified Partially Verified Unverified | | |
| 20-08-405-009-0000 20-08-123-025-0000 20-08-125-05-0000 20-08-125-045-0000 20-08-125-045-0000 20-02-2402-016-0000 20-02-230-044-0000 20-02-3109-027-0000 20-08-408-030-0000 20-16-216-018-0000 20-08-402-043-0000 20-08-402-043-0000 | 837 W 51ST ST 1236 W 50TH ST 6113 S STEWART AVE 1506 W 51ST ST 5241 S GREEN ST 6747 S RHODES AVE 6648 S EVANS AVE 6468 S UNIVERSITY AVE 5214 S MAY ST 315 W 58TH ST 5352 S HALSTED ST 937 W 51ST PL | Owned by City | RS-3 RS-3 RS-3 B3-2 RS-3 RS-3 B3-2 B1-2 RS-3 RS-3 C1-2 RS-3 | 20 NEW CITY 20 NEW CITY 20 ENGLEWOOD 20 NEW CITY 20 NEW CITY 20 WOODLAWN 20 WOODLAWN 20 WOODLAWN 20 NEW CITY 20 ENGLEWOOD 20 NEW CITY 20 NEW CITY 20 NEW CITY 20 NEW CITY | Unverified Partially Verified Unverified Unverified Unverified Unverified Unverified Unverified Unverified Unverified Unverified Partially Verified Partially Verified | | |
| 20-08-405-009-0000 20-08-123-029-0000 20-08-125-045-0000 20-08-125-045-0000 20-08-414-048-0000 20-22-422-016-0000 20-22-3109-027-0000 20-23-109-027-0000 20-08-408-030-0000 20-16-216-018-0000 20-08-408-014-0000 20-08-408-014-0000 20-08-408-014-0000 20-08-408-014-0000 20-08-316-025-0000 | 837 W 51ST ST 1236 W 50TH ST 6113 S STEWART AVE 1506 W 51ST ST 5241 S GREEN ST 6747 S RHODES AVE 6648 S EVANS AVE 6648 S UNIVERSITY AVE 5214 S MAY ST 315 W 58TH ST 5352 S HALSTED ST 937 W 51ST PL 5308 S EMERALD AVE | Owned by City | RS-3 RS-3 RS-3 B3-2 RS-3 RS-3 B3-2 B1-2 RS-3 C1-2 RS-3 RS-3 | 20 NEW CITY 20 NEW CITY 20 ENGLEWOOD 20 NEW CITY 20 NODOLAWN 20 WOODLAWN 20 WOODLAWN 20 NEW CITY 20 NEW CITY 20 ENGLEWOOD 20 NEW CITY 20 NEW CITY 20 NEW CITY 20 NEW CITY | Unverified Partially Verified Unverified | | |
| 20-08-405-009-0000 20-08-123-029-0000 20-08-125-045-0000 20-08-1125-045-0000 20-08-414-048-0000 20-22-2402-016-0000 20-23-109-027-0000 20-08-408-030-0000 20-08-408-030-0000 20-08-408-030-0000 20-08-408-014-0000 20-08-408-014-0000 20-08-408-014-0000 20-08-408-014-0000 20-08-408-040000 | 837 W 51ST ST 1236 W 50TH ST 6113 S STEWART AVE 1506 W 51ST ST 5241 S GREEN ST 6747 S RHODES AVE 6648 S EVANS AVE 6468 S UNIVERSITY AVE 5214 S MAY ST 315 W 58TH ST 5352 S HALSTED ST 937 W 51ST PL 5338 S EMERALD AVE 939 W 51ST ST | Owned by City | RS-3 RS-3 RS-3 B3-2 RS-3 RS-3 B3-2 B1-2 RS-3 RS-3 C1-2 RS-3 RS-3 RS-3 | 20 NEW CITY 20 NEW CITY 20 ENGLEWOOD 20 NEW CITY 20 NEW CITY 20 WOODLAWN 20 WOODLAWN 20 WOODLAWN 20 NEW CITY 20 ENGLEWOOD 20 NEW CITY | Unverified Partially Verified Unverified | | |
| 20-08-405-009-0000 20-08-123-025-0000 20-08-125-045-0000 20-08-125-045-0000 20-08-125-045-0000 20-02-2402-016-0000 20-02-230-044-0000 20-02-3109-027-0000 20-08-408-030-0000 20-16-216-018-0000 20-08-402-043-0000 20-08-402-043-0000 20-08-425-043-0000 20-08-425-043-0000 20-08-425-043-0000 | 837 W 51ST ST 1236 W 50TH ST 6113 S STEWART AVE 1506 W 51ST ST 5241 S GREEN ST 6747 S RHODES AVE 6648 S EVANS AVE 6468 S UNIVERSITY AVE 5214 S MAY ST 315 W 58TH ST 5352 S HALSTED ST 937 W 51ST PL 5308 S EMERALD AVE 939 W 51ST ST 5406 S CARPENTER ST | Owned by City | RS-3 RS-3 RS-3 B3-2 RS-3 RS-3 B3-2 B1-2 RS-3 C1-2 RS-3 RS-3 RS-3 RS-3 | 20 NEW CITY 20 NEW CITY 20 ENGLEWOOD 20 NEW CITY 20 NEW CITY 20 WOODLAWN 20 WOODLAWN 20 WOODLAWN 20 NEW CITY 20 ENGLEWOOD 20 NEW CITY | Unverified Partially Verified Unverified Vnverified Unverified Unverified Unverified Unverified Unverified Unverified | | |
| 20-08-405-009-0000 20-08-123-029-0000 20-08-125-045-0000 20-08-125-045-0000 20-08-414-048-0000 20-22-422-016-0000 20-22-30-044-0000 20-23-109-027-0000 20-08-408-0000 20-08-408-0000 20-08-408-0000 20-08-408-0000 20-08-408-0000 20-08-408-0000 20-08-408-00000 20-08-408-00000 20-08-408-000000 20-08-408-0000000 20-08-414-005-00000 20-08-414-005-00000 20-08-414-005-00000 | 837 W 51ST ST 1236 W 50TH ST 6113 S STEWART AVE 1506 W 51ST ST 5241 S GREEN ST 6747 S RHODES AVE 6648 S EVANS AVE 6648 S EVANS AVE 5214 S MAY ST 315 W 58TH ST 3532 S HALSTED ST 937 W 51ST PL 5308 S EMERALD AVE 939 W 51ST ST 840 W 53RD ST | Owned by City | RS-3 RS-3 RS-3 B3-2 RS-3 RS-3 B3-2 B1-2 RS-3 RS-3 C1-2 RS-3 RS-3 RS-3 RS-3 | 20 NEW CITY 20 NEW CITY 20 ENGLEWOOD 20 NEW CITY 20 NODOLAWN 20 WOODLAWN 20 WOODLAWN 20 NEW CITY 20 ENGLEWOOD 20 NEW CITY 20 ENGLEWOOD 20 NEW CITY | Unverified Partially Verified Unverified | | - |
| 20-08-405-009-0000 20-08-123-029-0000 20-08-125-045-0000 20-08-125-045-0000 20-08-414-048-0000 20-22-230-044-0000 20-22-230-044-0000 20-23-109-027-0000 20-08-408-030-0000 20-08-408-030-0000 20-08-408-014-0000 20-08-408-014-0000 20-08-408-014-0000 20-08-408-0000 20-08-408-0000 20-08-408-0000 20-08-408-0000 20-08-408-00000 20-08-408-00000 20-08-408-00000 20-08-408-00000 | 837 W 51ST ST 1236 W 50TH ST 6113 S STEWART AVE 1506 W 51ST ST 5241 S GREEN ST 6747 S RHODES AVE 6648 S EVANS AVE 6648 S UNIVERSITY AVE 5214 S MAY ST 315 W 58TH ST 5352 S HALSTED ST 937 W 51ST PL 5308 S EMERALD AVE 939 W 51ST ST 5406 S CARPENTER ST 840 W 53RD ST 815 W 51ST ST | Owned by City | RS-3 RS-3 RS-3 RS-3 RS-3 RS-3 RS-3 C1-2 RS-3 RS-3 RS-3 RS-3 RS-3 RS-3 RS-3 RS-3 | 20 NEW CITY 20 NEW CITY 20 NEW CITY 20 ENGLEWOOD 20 NEW CITY 20 NEW CITY 20 WOODLAWN 20 WOODLAWN 20 WOODLAWN 20 NEW CITY 20 ENGLEWOOD 20 NEW CITY | Unverified Partially Verified Unverified | | |
| 20-08-405-009-0000 20-08-123-025-0000 20-08-125-045-0000 20-08-125-045-0000 20-08-125-045-0000 20-02-2402-016-0000 20-02-230-044-0000 20-02-230-0040-0000 20-16-216-018-0000 20-08-402-043-0000 20-08-402-043-0000 20-08-405-018-0000 20-08-405-018-0000 20-08-404-009-0000 20-08-414-057-0000 20-08-405-018-0000 20-08-305-0107-0000 | 837 W 51ST ST 1236 W 50TH ST 6113 S STEWART AVE 1506 W 51ST ST 5241 S GREEN ST 6747 S RHODES AVE 6648 S EVANS AVE 6468 S EVANS AVE 5214 S MAY ST 315 W 58TH ST 5352 S HALSTED ST 937 W 51ST PL 5308 S EMERALD AVE 939 W 51ST ST 5406 S CARPENTER ST 840 W 53RD ST 815 W 51ST ST 5149 S EMERALD AVE | Owned by City | RS-3 RS-3 RS-3 RS-3 RS-3 RS-3 RS-3 RS-3 | 20 NEW CITY 20 NEW CITY 20 ENGLEWOOD 20 NEW CITY 20 NEW CITY 20 WOODLAWN 20 WOODLAWN 20 WOODLAWN 20 NEW CITY 20 ENGLEWOOD 20 NEW CITY | Unverified Partially Verified Unverified | | - |
| 20-08-405-009-0000 20-08-123-029-0000 20-08-125-045-0000 20-08-125-045-0000 20-08-414-048-0000 20-28-420-116-0000 20-22-422-016-0000 20-23-109-027-0000 20-08-408-0000 20-16-216-018-0000 20-08-408-0010-0000 20-08-408-0010-0000 20-08-408-0000 20-08-408-0000 20-08-408-0000 20-08-408-0000 20-08-408-0000 20-08-408-0010-0000 20-08-408-0010-0000 20-08-408-018-0000 20-08-408-018-0000 20-09-316-018-0000 20-09-316-018-0000 20-09-316-018-0000 | 837 W 51ST ST 1236 W 50TH ST 6113 S STEWART AVE 1506 W 51ST ST 5241 S GREEN ST 6747 S RHODES AVE 6648 S EVANS AVE 6648 S EVANS AVE 6468 S UNIVERSITY AVE 5214 S MAY ST 315 W 58TH ST 352 S HALSTED ST 937 W 51ST 51 5308 S EMERALD AVE 939 W 51ST ST 840 W 53RD ST 815 W 53RD ST 815 W 51ST ST 840 W 53RD ST 815 W 51ST ST 840 W 53RD ST | Owned by City | RS-3 RS-3 RS-3 RS-3 RS-3 RS-3 RS-3 C1-2 RS-3 RS-3 RS-3 RS-3 RS-3 RS-3 RS-3 RS-3 | 20 NEW CITY 20 NEW CITY 20 NEW CITY 20 ENGLEWOOD 20 NEW CITY 20 NEW CITY 20 WOODLAWN 20 WOODLAWN 20 WOODLAWN 20 NEW CITY 20 ENGLEWOOD 20 NEW CITY | Unverified Partially Verified Unverified | | - |
| 20-08-405-009-0000 20-08-123-029-0000 20-08-125-045-0000 20-08-125-045-0000 20-08-414-048-0000 20-22-422-016-0000 20-23-109-027-0000 20-23-109-027-0000 20-08-408-030-0000 20-08-425-024-0000 20-08-406-014-0000 20-08-404-009-0000 20-08-405-018-0000 20-08-405-018-0000 20-08-405-018-0000 20-08-405-018-0000 20-08-405-018-0000 20-08-405-018-0000 20-09-311-017-0000 20-09-311-017-0000 20-09-311-028-0000 20-09-311-028-0000 | 837 W 51ST ST 1236 W 50TH ST 6113 S STEWART AVE 1506 W 51ST ST 5241 S GREEN ST 6747 S RHODES AVE 6648 S EVANS AVE 6648 S EVANS AVE 6648 S EVANS SAVE 5214 S MAY ST 315 W 58TH ST 315 W 58TH ST 5302 S HALSTED ST 937 W 51ST PL 5308 S EMERALD AVE 939 W 51ST ST 5406 S CARPENTER ST 840 W 53RD ST 815 W 51ST ST 5149 S EMERALD AVE 516 S EMERALD AVE 6429 S EVANS AVE | Owned by City | RS-3 RS-3 RS-3 RS-3 RS-3 RS-3 C1-2 RS-3 C1-2 RS-3 RT-4 RS-3 RT-4 RS-3 RS-3 RS-3 RS-3 RS-3 RS-3 RS-3 RS-3 | 20 NEW CITY 20 NEW CITY 20 NEW CITY 20 ENGLEWOOD 20 NEW CITY 20 NEW CITY 20 WOODLAWN 20 WOODLAWN 20 NEW CITY | Unverified Partially Verified Unverified Partially Verified Partially Verified | | - |
| 20-08-405-009-0000 20-08-123-029-0000 20-08-125-045-0000 20-08-125-045-0000 20-08-414-048-0000 20-28-420-116-0000 20-22-422-016-0000 20-23-109-027-0000 20-08-408-0000 20-16-216-018-0000 20-08-408-0010-0000 20-08-408-0010-0000 20-08-408-0000 20-08-408-0000 20-08-408-0000 20-08-408-0000 20-08-408-0000 20-08-408-0010-0000 20-08-408-0010-0000 20-08-408-018-0000 20-08-408-018-0000 20-09-316-018-0000 20-09-316-018-0000 20-09-316-018-0000 | 837 W 51ST ST 1236 W 50TH ST 6113 S STEWART AVE 1506 W 51ST ST 5241 S GREEN ST 6747 S RHODES AVE 6648 S EVANS AVE 6648 S EVANS AVE 6468 S UNIVERSITY AVE 5214 S MAY ST 315 W 58TH ST 352 S HALSTED ST 937 W 51ST 51 5308 S EMERALD AVE 939 W 51ST ST 840 W 53RD ST 815 W 53RD ST 815 W 51ST ST 840 W 53RD ST 815 W 51ST ST 840 W 53RD ST | Owned by City | RS-3 RS-3 RS-3 RS-3 RS-3 RS-3 RS-3 C1-2 RS-3 RS-3 RS-3 RS-3 RS-3 RS-3 RS-3 RS-3 | 20 NEW CITY 20 NEW CITY 20 NEW CITY 20 ENGLEWOOD 20 NEW CITY 20 NEW CITY 20 WOODLAWN 20 WOODLAWN 20 WOODLAWN 20 NEW CITY 20 ENGLEWOOD 20 NEW CITY | Unverified Partially Verified Unverified | | - |
| 20-08-405-009-0000 20-08-123-029-0000 20-08-125-045-0000 20-08-125-045-0000 20-08-414-048-0000 20-28-420-16-6-0000 20-22-422-016-0000 20-22-30-044-0000 20-23-109-027-0000 20-08-408-030-0000 20-08-422-043-0000 20-08-408-014-0000 20-09-316-025-0000 20-08-405-0000 20-08-405-010-0000 20-08-405-010-0000 20-08-405-010-0000 20-08-410-017-0000 20-09-316-028-0000 20-09-316-028-0000 20-09-310-020-0000 20-09-310-020-0000 20-09-310-022-00000 20-09-310-022-00000 20-09-310-022-00000 20-09-310-022-00000 | 837 W 51ST ST 1236 W 50TH ST 6113 S STEWART AVE 1506 W 51ST ST 5241 S GREEN ST 6747 S RHODES AVE 6648 S EVANS AVE 6648 S EVANS AVE 5145 S MAY ST 315 W 58TH ST 315 W 58TH ST 5352 S HALSTED ST 937 W 51ST 51 5308 S EMERALD AVE 939 W 51ST ST 840 W 53RD ST 815 W 53RD ST 815 W 51ST ST 840 W 53RD ST 815 W 51ST ST 549 S EMERALD AVE 5316 S HALSTED ST | Owned by City | RS-3 RS-3 RS-3 RS-3 RS-3 RS-3 RS-3 C1-2 RS-3 RS-3 RS-3 RS-3 RS-3 RS-3 RS-3 RS-3 | 20 NEW CITY 20 NEW CITY 20 ENGLEWOOD 20 NEW CITY 20 NEW CITY 20 NEW CITY 20 WOODLAWN 20 WOODLAWN 20 WOODLAWN 20 NEW CITY 20 ENGLEWOOD 20 NEW CITY | Unverified Partially Verified Unverified Partially Verified | | - |
| 20-08-405-009-0000 20-08-123-025-0000 20-08-123-005-0000 20-08-125-045-0000 20-08-125-045-0000 20-08-140-048-0000 20-22-230-044-0000 20-22-230-044-0000 20-16-216-018-0000 20-08-408-030-0000 20-08-402-043-0000 20-08-422-043-0000 20-08-425-025-0000 20-08-414-057-0000 20-08-414-057-0000 20-08-415-025-0000 20-08-316-025-0000 20-08-316-025-0000 20-08-316-025-0000 20-08-316-025-0000 20-08-316-025-0000 20-09-316-028-0000 20-09-316-028-0000 20-09-316-028-0000 20-09-316-028-0000 | 837 W 51ST ST 1236 W 50TH ST 6113 S STEWART AVE 1506 W 51ST ST 5241 S GREEN ST 6747 S RHODES AVE 6648 S EVANS AVE 6468 S UNIVERSITY AVE 5214 S MAY ST 315 W 58TH ST 5352 S HALSTED ST 937 W 51ST PL 5308 S EMERALD AVE 939 W 51ST ST 5406 S CARPENTER ST 840 W 53RD ST 815 W 51ST ST 5149 S EMERALD AVE 9316 S EMERALD AVE 9429 S EVANS AVE 5102 S UNION AVE | Owned by City | RS-3 RS-3 RS-3 RS-3 RS-3 RS-3 RS-3 RS-3 | 20 NEW CITY 20 NEW CITY 20 ENGLEWOOD 20 NEW CITY 20 NEW CITY 20 WOODLAWN 20 WOODLAWN 20 WOODLAWN 20 NEW CITY 20 ENGLEWOOD 20 NEW CITY | Unverified Partially Verified Unverified | | |
| 20-08-405-009-0000 20-08-123-022-0000 20-08-125-045-0000 20-08-125-045-0000 20-08-125-045-0000 20-02-24-02-016-0000 20-22-230-044-0000 20-22-230-044-0000 20-08-408-030-0000 20-16-216-018-0000 20-08-406-014-0000 20-09-316-025-0000 20-08-414-057-0000 20-08-414-057-0000 20-08-415-025-0000 20-09-301-017-0000 20-09-301-017-0000 20-09-301-017-0000 20-09-301-017-0000 20-09-301-017-0000 20-09-301-017-0000 20-09-301-017-0000 20-09-301-017-0000 20-09-301-017-0000 20-09-311-017-0000 20-09-311-017-0000 | 837 W 51ST ST 1236 W 50TH ST 6113 S STEWART AVE 1506 W 51ST ST 5241 S GREEN ST 6747 S RHODES AVE 6648 S EVANS AVE 6648 S EVANS AVE 6648 S EVANS AVE 5214 S MAY ST 315 W 58TH ST 3532 S HALSTED ST 937 W 51ST PL 5308 S EMERALD AVE 939 W 51ST ST 5406 S CARPENTER ST 840 W 53RD ST 815 W 53RD ST 5149 S EMERALD AVE 6429 S EVANS AVE 6429 S EVANS AVE 5102 S UNION AVE 5516 S HALSTED ST 857 W 49TH PL | Owned by City | RS-3 RS-3 RS-3 RS-3 RS-3 RS-3 RS-3 RS-3 | 20 NEW CITY 20 NEW CITY 20 ENGLEWOOD 20 NEW CITY 20 NEW CITY 20 NEW CITY 20 WOODLAWN 20 WOODLAWN 20 WOODLAWN 20 WOODLAWN 20 NEW CITY 20 ENGLEWOOD 20 NEW CITY 20 WOODLAWN 20 NEW CITY 20 ENGLEWOOD 20 NEW CITY | Unverified Partially Verified Unverified Partially Verified Unverified Unverified | | - |
| 20-08-405-009-0000 20-08-123-025-0000 20-08-125-045-0000 20-08-125-045-0000 20-08-125-045-0000 20-08-126-045-0000 20-22-220-016-0000 20-22-230-044-0000 20-23-109-027-0000 20-08-408-030-0000 20-08-422-043-0000 20-08-422-043-0000 20-08-425-025-0000 20-08-405-018-0000 20-08-414-057-0000 20-09-316-028-0000 20-09-316-028-0000 20-09-316-028-0000 20-09-316-028-0000 20-09-316-028-0000 20-09-316-028-0000 20-09-316-028-0000 20-09-316-028-0000 20-09-316-028-0000 20-09-316-028-0000 20-08-213-001-0000 20-08-213-001-0000 20-08-213-001-0000 | 837 W 51ST ST 1236 W 50TH ST 6113 S STEWART AVE 1506 W 51ST ST 5241 S GREEN ST 6747 S RHODES AVE 6648 S EVANS AVE 6468 S EVANS AVE 5468 S EVANS AVE 5512 S HALSTED ST 937 W 51ST PL 5308 S EMERALD AVE 939 W 51ST ST 5406 S CARPENTER ST 840 W 53RD ST 815 W 51ST ST 5149 S EMERALD AVE 949 S EMERALD AVE 9516 S HALSTED ST 9510 NION AVE 9516 S HALSTED ST 957 W 49TH PL 957 W 57TH ST | Owned by City | RS-3 RS-3 RS-3 RS-3 RS-3 RS-3 RS-3 RS-3 | 20 NEW CITY 20 NEW CITY 20 ENGLEWOOD 20 NEW CITY 20 NEW CITY 20 WOODLAWN 20 WOODLAWN 20 WOODLAWN 20 NEW CITY 20 ENGLEWOOD 20 NEW CITY | Unverified Partially Verified Unverified Partially Verified Partially Verified Unverified | | - |
| 20-08-405-009-0000 20-08-123-029-0000 20-08-125-045-0000 20-08-125-045-0000 20-08-414-048-0000 20-28-420-116-0000 20-22-422-016-0000 20-23-109-027-0000 20-23-109-027-0000 20-08-408-0000 20-08-408-0000 20-08-408-0010-0000 20-08-408-0000 20-08-408-0000 20-08-408-0010-0000 20-08-408-0010-0000 20-08-408-0010-0000 20-08-408-018-0000 20-08-410-010-0000 20-09-310-028-0000 20-09-310-028-0000 20-09-310-028-0000 20-09-310-022-0000 20-09-310-022-0000 20-09-310-022-0000 20-09-310-022-0000 20-09-310-022-0000 20-09-310-022-0000 20-09-310-020-0000 20-09-310-020-0000 20-09-310-020-0000 20-08-213-001-00000 20-08-213-001-00000 20-08-213-001-00000 20-08-213-001-00000 | 837 W 51ST ST 1236 W 50TH ST 6113 S STEWART AVE 1506 W 51ST ST 5241 S GREEN ST 6747 S RHODES AVE 6648 S EVANS AVE 6648 S EVANS AVE 6468 S UNIVERSITY AVE 5214 S MAY ST 315 W 58TH ST 315 W 58TH ST 5352 S HALSTED ST 937 W 51ST 51 5308 S EMERALD AVE 939 W 51ST ST 840 W 53RD ST 815 W 51ST ST 840 W 53RD ST 815 W 51ST ST 1549 S EMERALD AVE 5316 S EMERALD AVE 5316 S EMERALD AVE 5316 S EMERALD AVE 5316 S HALSTED ST 537 W 49TH PL 820 W 50TH ST 5404 S LAFLIN ST | Owned by City | RS-3 RS-3 RS-3 RS-3 RS-3 RS-3 RS-3 C1-2 RS-3 RS-3 RS-3 RS-3 RS-3 RS-3 RS-3 RS-3 | 20 NEW CITY 20 NEW CITY 20 NEW CITY 20 ENGLEWOOD 20 NEW CITY 20 NEW CITY 20 WOODLAWN 20 WOODLAWN 20 WOODLAWN 20 NEW CITY 20 ENGLEWOOD 20 NEW CITY | Unverified Partially Verified Unverified Partially Verified Unverified Unverified Unverified Partially Verified Unverified Partially Verified Unverified | | - |
| 20-08-405-009-0000 20-08-123-022-0000 20-08-125-045-0000 20-08-125-045-0000 20-08-125-045-0000 20-02-2402-016-0000 20-02-2402-016-0000 20-02-230-044-0000 20-02-230-044-0000 20-08-408-030-0000 20-16-216-018-0000 20-08-406-014-0000 20-09-316-025-0000 20-08-414-057-0000 20-08-414-057-0000 20-08-416-018-0000 20-09-301-017-0000 20-09-301-017-0000 20-09-301-017-0000 20-09-301-017-0000 20-09-301-017-0000 20-09-316-028-0000 20-09-316-028-0000 20-08-213-001-0000 20-08-213-001-0000 20-08-213-001-0000 20-08-213-001-0000 20-08-213-001-0000 20-08-213-001-0000 20-08-213-001-0000 20-08-213-001-0000 20-08-213-001-0000 20-08-317-021-0000 | 837 W 51ST ST 1236 W 50TH ST 6113 S STEWART AVE 1506 W 51ST ST 5241 S GREEN ST 6747 S RHODES AVE 6648 S EVANS AVE 6648 S EVANS AVE 6648 S UNIVERSITY AVE 5214 S MAY ST 315 W 58TH ST 335 S HALSTED ST 937 W 51ST PL 5308 S EMERALD AVE 939 W 51ST ST 5406 S CARPENTER ST 840 W 53RD ST 815 W 53RD ST 5149 S EMERALD AVE 5316 S HALSTED ST 517 S S S S S S S S S S S S S S S S S S S | Owned by City | RS-3 RS-3 RS-3 RS-3 RS-3 RS-3 RS-3 RS-3 | 20 NEW CITY 20 NEW CITY 20 NEW CITY 20 ENGLEWOOD 20 NEW CITY 20 NEW CITY 20 WOODLAWN 20 WOODLAWN 20 WOODLAWN 20 WOODLAWN 20 NEW CITY 20 ENGLEWOOD 20 NEW CITY | Unverified Partially Verified Unverified Partially Verified Unverified Partially Verified Unverified Unverified Unverified Unverified | | - |
| 20-08-405-009-0000 20-08-123-025-0000 20-08-125-045-0000 20-08-125-045-0000 20-08-125-045-0000 20-08-125-045-0000 20-28-13-046-0000 20-22-330-044-0000 20-23-109-027-0000 20-08-408-030-0000 20-08-422-043-0000 20-08-422-043-0000 20-08-425-025-0000 20-08-445-025-0000 20-08-445-018-0000 20-08-414-057-0000 20-08-415-018-0000 20-09-316-028-0000 20-09-316-028-0000 20-08-213-031-032-0000 20-08-213-031-032-0000 20-08-213-034-0000 20-08-213-034-0000 20-08-213-034-0000 20-08-213-034-0000 20-08-213-034-0000 20-08-317-021-0000 20-08-317-021-0000 20-08-318-035-0000 20-08-318-035-0000 20-08-318-035-0000 20-08-318-035-0000 20-08-318-035-0000 20-08-318-035-0000 | 837 W 51ST ST 1236 W 50TH ST 6113 S STEWART AVE 1506 W 51ST ST 5241 S GREEN ST 6747 S RHODES AVE 6648 S EVANS AVE 6648 S EVANS AVE 6468 S UNIVERSITY AVE 5214 S MAY ST 315 W 58TH ST 5352 S HALSTED ST 937 W 51ST PL 5308 S EMERALD AVE 939 W 51ST ST 5406 S CARPENTER ST 840 W 53RD ST 815 W 51ST ST 5149 S EMERALD AVE 516 S HALSTED ST 519 S EVANS AVE 5102 S UNION AVE 5516 S HALSTED ST 857 W 49TH PL 820 W 50TH ST 5404 S LAFLIN ST 5411 S CARPENTER ST 5424 S LAFLIN ST 5311 S CARPENTER ST 5311 S CARPENTER ST 5311 S CARPENTER ST | Owned by City | RS-3 RS-3 RS-3 RS-3 RS-3 RS-3 RS-3 RS-3 | 20 NEW CITY 20 NEW CITY 20 ENGLEWOOD 20 NEW CITY 20 NEW CITY 20 WOODLAWN 20 WOODLAWN 20 WOODLAWN 20 NEW CITY 20 ENGLEWOOD 20 NEW CITY | Unverified Partially Verified Unverified Partially Verified Unverified Unverified Unverified Unverified Unverified Unverified | | - |
| 20-08-405-009-0000 20-08-123-029-0000 20-08-125-045-0000 20-08-125-045-0000 20-08-414-048-0000 20-28-410-0000 20-22-422-016-0000 20-22-30-044-0000 20-23-109-027-0000 20-08-408-0000 20-08-408-0000 20-08-408-0010-0000 20-08-408-0010-0000 20-08-408-0010-0000 20-08-408-0010-0000 20-08-408-0010-0000 20-08-408-0010-0000 20-08-410-0000 20-09-316-028-0000 20-08-310-0000 20-09-310-020-0000 20-08-213-001-0000 20-08-213-001-0000 20-08-313-001-0000 20-08-317-021-0000 20-08-318-005-0000 20-08-318-005-0000 20-08-318-005-0000 20-09-310-0303-00000 20-08-318-005-00000 20-09-310-0303-00000 20-08-318-005-00000 20-09-310-0303-00000 20-09-310-0303-00000 20-08-318-005-00000 20-09-310-0303-00000 20-08-318-005-00000 | 837 W 51ST ST 1236 W 50TH ST 1236 W 50TH ST 1236 W 50TH ST 1236 W 51ST ST 5241 S GREEN ST 5747 S RHODES AVE 6648 S EVANS AVE 6468 S UNIVERSITY AVE 5214 S MAY ST 315 W 58TH ST 5352 S HALSTED ST 937 W 51ST PL 5308 S EMERALD AVE 939 W 51ST ST 5406 S CARPENTER ST 840 W 53RD ST 815 W 51ST ST 5149 S EMERALD AVE 516 S EMERALD AVE 517 W 49TH PL 820 W 50TH ST 5404 S LAFLIN ST 5311 S CARPENTER ST 5404 S LAFLIN ST 5311 S CARPENTER ST 5404 S LAFLIN ST 5311 S CARPENTER ST 5404 S LAFLIN ST 5313 S THROOP ST 5555 W GARFIELD BLVD 5500 S ABERDEEN ST | Owned by City | RS-3 RS-3 RS-3 RS-3 RS-3 RS-3 RS-3 RS-3 | 20 NEW CITY 20 NEW CITY 20 ENGLEWOOD 20 NEW CITY 20 NEW CITY 20 NEW CITY 20 WOODLAWN 20 WOODLAWN 20 WOODLAWN 20 NEW CITY 20 ENGLEWOOD 20 NEW CITY | Unverified Partially Verified Unverified Partially Verified Unverified Partially Verified Unverified Partially Verified Unverified Partially Verified Unverified Unverified Unverified Unverified Unverified Unverified Unverified Unverified Unverified | | - |
| 20-08-405-009-0000 20-08-123-029-0000 20-08-123-005-0000 20-08-125-045-0000 20-08-414-048-0000 20-28-420-106-0000 20-22-422-016-0000 20-22-30-044-0000 20-23-109-027-0000 20-08-408-0000 20-08-408-0000 20-08-408-0000 20-08-408-0000 20-08-408-009-0000 20-08-408-0010-0000 20-08-408-0010-0000 20-08-408-0010-0000 20-08-408-0000 20-08-418-005-0000 20-08-213-001-0000 20-08-213-001-0000 20-08-213-001-0000 20-08-316-028-0000 20-08-316-028-0000 20-08-318-005-0000 20-08-318-005-0000 20-08-318-005-0000 20-08-318-005-0000 20-08-318-005-0000 20-08-318-005-0000 20-08-318-005-0000 20-08-318-005-0000 20-08-318-005-0000 20-08-318-005-0000 20-08-318-005-0000 20-08-318-005-0000 20-08-318-005-0000 20-08-318-005-0000 20-08-318-005-0000 20-08-318-005-0000 20-08-318-005-0000 20-08-318-005-0000 20-08-318-005-0000 20-08-418-005-0000 | 837 W 51ST ST 1236 W 50TH ST 6113 S STEWART AVE 1506 W 51ST ST 5241 S GREEN ST 6747 S RHODES AVE 6648 S EVANS AVE 6648 S EVANS AVE 6648 S EVANS AVE 5214 S MAY ST 315 W 58TH ST 315 W 58TH ST 315 W 51ST PL 5308 S EMERALD AVE 939 W 51ST ST 5406 S CARPENTER ST 840 W 53RD ST 815 W 51ST ST 5149 S EMERALD AVE 5102 S UNION AVE 5102 S UNION AVE 5102 S UNION AVE 5103 S EMERALD AVE 6429 S EVANS AVE 5102 S UNION AVE 5103 S UNION AVE 5104 S UNION ST 857 W 49TH PL 820 W 50TH ST 5311 S CARPENTER ST 5321 S CARPENTER ST 5321 S EMERALD AVE 6430 S THROOP ST 655 W GARFIELD BLVD 5500 S ABERDEEN ST 5719 S LAFAVETTE AVE | Owned by City | RS-3 RS-3 RS-3 RS-3 RS-3 RS-3 RS-3 RS-3 | 20 NEW CITY 20 NEW CITY 20 ENGLEWOOD 20 NEW CITY 20 NEW CITY 20 NEW CITY 20 WOODLAWN 20 WOODLAWN 20 WOODLAWN 20 NEW CITY 20 ENGLEWOOD 20 NEW CITY 20 N | Unverified Partially Verified Unverified Partially Verified Unverified | | - |
| 20-08-405-009-0000 20-08-123-029-0000 20-08-125-045-0000 20-08-125-045-0000 20-08-125-045-0000 20-02-240-2016-0000 20-22-230-044-0000 20-22-230-044-0000 20-16-216-018-0000 20-16-216-018-0000 20-08-402-043-0000 20-08-402-043-0000 20-08-414-052-0000 20-08-414-057-0000 20-08-415-051-0000 20-09-316-025-0000 20-09-316-025-0000 20-09-316-025-0000 20-09-316-025-0000 20-09-316-025-0000 20-09-316-028-0000 20-09-316-028-0000 20-09-316-028-0000 20-09-316-028-0000 20-08-131-301-0000 20-08-131-301-0000 20-08-317-021-0000 20-08-317-021-0000 20-08-318-005-0000 20-08-318-005-0000 20-08-114-002-0000 20-16-102-006-0000 20-16-102-006-0000 20-16-115-006-0000 20-08-315-0021-0000 20-16-115-006-0000 20-16-125-006-0000 20-16-125-006-0000 | 837 W 51ST ST 1236 W 50TH ST 6113 S STEWART AVE 1506 W 51ST ST 5241 S GREEN ST 6747 S RHODES AVE 6648 S EVANS AVE 6648 S EVANS AVE 6468 S UNIVERSITY AVE 5214 S MAY ST 315 W 58TH ST 335 S HALSTED ST 937 W 51ST PL 5308 S EMERALD AVE 939 W 51ST ST 5406 S CARPENTER ST 840 W 53RD ST 815 W 53RD ST 5149 S EMERALD AVE 5316 S TAPPENTER ST 5311 S CARPENTER ST 5321 S EMERALD AVE 4803 S THROOP ST 655 W GARRIELD BLVD 5200 S ABERDEEN ST 5719 S LAFAYETTE AVE 642 W GARRIELD BLVD | Owned by City | RS-3 RS-3 RS-3 RS-3 RS-3 RS-3 RS-3 RS-3 | 20 NEW CITY 20 WOODLAWN 20 WOODLAWN 20 WOODLAWN 20 WOODLAWN 20 NEW CITY 20 ENGLEWOOD 20 NEW CITY | Unverified Partially Verified Unverified Partially Verified Unverified | | - |
| 20-08-405-009-0000 20-08-123-029-0000 20-08-125-045-0000 20-08-125-045-0000 20-08-414-048-0000 20-28-410-016-0000 20-22-22-016-0000 20-22-230-044-0000 20-23-109-027-0000 20-16-216-018-0000 20-08-422-043-0000 20-08-422-043-0000 20-08-422-043-0000 20-08-425-00000 20-08-414-057-0000 20-08-415-018-0000 20-09-316-025-0000 20-08-131-017-0000 20-09-316-028-0000 20-08-131-031-0000 20-08-131-031-0000 20-08-131-031-0000 20-08-131-031-0000 20-08-131-031-0000 20-08-131-031-0000 20-08-131-031-0000 20-08-131-031-0000 20-08-131-031-0000 20-08-131-031-0000 20-08-131-031-0000 20-08-131-031-0000 20-08-131-031-0000 20-08-131-031-0000 20-08-131-031-0000 20-08-131-031-0000 20-08-131-031-0000 20-08-131-031-0000 20-08-131-031-0000 20-08-131-031-0000 20-08-131-031-0000 20-08-131-031-0000 20-08-131-031-0000 20-08-317-031-0000 20-08-317-031-0000 20-08-317-031-0000 20-08-317-031-0000 20-08-317-031-0000 20-08-317-031-0000 20-08-317-031-0000 20-08-317-031-0000 20-08-317-031-0000 20-08-317-031-0000 20-08-317-031-0000 20-08-317-031-0000 | 837 W 51ST ST 1236 W 50TH ST 6113 S STEWART AVE 1506 W 51ST ST 5241 S GREEN ST 6747 S RHODES AVE 6648 S EVANS AVE 6648 S EVANS AVE 6468 S UNIVERSITY AVE 5214 S MAY ST 315 W 58TH ST 5352 S HALSTED ST 937 W 51ST PL 5308 S EMERALD AVE 939 W 51ST ST 5406 S CARPENTER ST 840 W 53RD ST 815 W 51ST ST 5149 S EMERALD AVE 5316 S AND ST 5311 S CARPENTER ST 5404 S LAFLIN ST 5311 S CARPENTER ST 5422 S EMERALD AVE 4803 S THROOP ST 555 W GARFIELD BLVD 5500 S ABERDEEN ST 5719 S LAFAYETTE AVE 642 W GARFIELD BLVD 610 W 54TH PL | Owned by City | RS-3 RS-3 RS-3 RS-3 RS-3 RS-3 RS-3 RS-3 | 20 NEW CITY 20 WOODLAWN 20 WOODLAWN 20 WOODLAWN 20 WOODLAWN 20 NEW CITY 20 ENGLEWOOD 20 NEW CITY | Unverified Partially Verified Unverified Partially Verified Unverified | | - |
| 20-08-405-009-0000 20-08-123-022-0000 20-08-123-025-0000 20-08-125-045-0000 20-08-125-045-0000 20-28-129-044-0000 20-22-230-044-0000 20-22-230-044-0000 20-18-18-018-0000 20-18-18-018-0000 20-08-408-018-0000 20-08-408-018-0000 20-08-408-018-0000 20-08-408-018-0000 20-08-408-018-0000 20-08-408-018-0000 20-09-316-028-0000 20-09-310-018-0000 20-09-310-018-0000 20-09-310-018-0000 20-09-310-018-0000 20-09-310-018-0000 20-09-310-018-0000 20-09-310-018-0000 20-09-310-018-0000 20-08-13-030-0000 20-08-13-030-0000 20-08-13-030-0000 20-08-13-030-0000 20-08-13-030-0000 20-08-13-030-0000 20-08-13-030-0000 20-08-13-0000 20-08-13-0000 20-08-13-0000 20-08-13-0000 20-08-13-0000 20-08-13-0000 20-08-13-0000 20-08-13-0000 20-08-13-0000 20-08-13-0000 20-08-13-0000 20-08-13-00000 20-08-13-0000 | 837 W 51ST ST 1236 W 50TH ST 6113 S STEWART AVE 1506 W 51ST ST 5241 S GREEN ST 6747 S RHODES AVE 6648 S EVANS AVE 6648 S EVANS AVE 6648 S EVANS AVE 5214 S MAY ST 315 W 58TH ST 315 W 58TH ST 337 W 51ST PL 5308 S EMERALD AVE 939 W 51ST ST 5406 S CARPENTER ST 840 W 53RD ST 815 W 51ST ST 5149 S EMERALD AVE 6429 S EVANS AVE 6429 S EVANS AVE 5102 S UNION AVE 5102 S UNION AVE 5103 S EMERALD AVE 6429 S EVANS AVE 5103 S UNION AVE 5104 S EMERALD AVE 6429 S EVANS AVE 5105 S HALSTED ST 857 W 49TH PL 820 W 50TH ST 5311 S CARPENTER ST 5232 S EMERALD AVE 64303 S THROOP ST 655 W GARFIELD BLVD 6500 S ABERDEEN ST 5719 S LAFAVETTE AVE 642 W GARFIELD BLVD 610 W 54TH PL 824 W 54TH PL | Owned by City | RS-3 RS-3 RS-3 RS-3 RS-3 RS-3 RS-3 RS-3 | 20 NEW CITY 20 NEW CITY 20 NEW CITY 20 ENGLEWOOD 20 NEW CITY 20 NEW CITY 20 NOODLAWN 20 WOODLAWN 20 WOODLAWN 20 WOODLAWN 20 NEW CITY 20 ENGLEWOOD 20 NEW CITY 20 ENGLEWOOD 20 NEW CITY | Unverified Partially Verified Unverified Partially Verified Unverified Partially Verified Unverified Partially Verified Unverified | | |
| 20-08-405-009-0000 20-08-123-029-0000 20-08-125-045-0000 20-08-125-045-0000 20-08-125-045-0000 20-08-125-045-0000 20-22-220-044-0000 20-22-230-044-0000 20-22-230-044-0000 20-16-216-018-0000 20-08-402-043-0000 20-08-402-043-0000 20-08-414-057-0000 20-08-414-057-0000 20-08-416-051-0000 20-09-316-025-0000 20-09-316-025-0000 20-09-310-025-0000 20-09-310-025-0000 20-09-310-025-0000 20-09-310-025-0000 20-09-310-025-0000 20-09-310-025-0000 20-09-310-025-0000 20-09-310-025-0000 20-09-310-025-0000 20-09-310-025-0000 20-08-131-031-0000 20-08-131-031-0000 20-08-131-001-0000 20-08-131-001-0000 20-08-131-001-0000 20-08-131-001-0000 20-08-131-001-0000 20-08-131-001-0000 20-08-131-001-0000 20-08-131-001-0000 20-08-131-001-0000 20-08-131-001-0000 20-08-131-001-0000 20-08-131-001-0000 20-08-131-001-0000 20-08-131-001-0000 20-08-131-001-0000 20-08-131-001-0000 20-08-131-001-0000 20-08-131-001-0000 20-08-131-001-0000 20-08-131-001-0000 20-08-131-001-0000 20-08-131-001-0000 20-08-131-001-0000 20-08-131-001-0000 20-08-131-001-0000 | 837 W 51ST ST 1236 W 50TH ST 6113 S STEWART AVE 1506 W 51ST ST 5241 S GREEN ST 6747 S RHODES AVE 6648 S EVANS AVE 6648 S EVANS AVE 6648 S EVANS AVE 5214 S MAY ST 315 W 58TH ST 5352 S HALSTED ST 937 W 51ST PL 5308 S EMERALD AVE 939 W 51ST ST 5406 S CARPENTER ST 840 W 53RD ST 815 W 53RD ST 815 W 53RD ST 5149 S EMERALD AVE 5316 S TAPPENTER ST 532 S EMERALD AVE 5315 S TAPPENTER ST 532 S EMERALD AVE 642 S EVANS AVE 6504 S APPENTER ST 532 S EMERALD AVE 6505 S M GARFIELD BLVD 5200 S ABERDEEN ST 5719 S LAFAYETTE AVE 642 W GARRIELD BLVD 610 W 54TH PL 8430 S MAY ST | Owned by City | RS-3 RS-3 RS-3 RS-3 RS-3 RS-3 RS-3 RS-3 | 20 NEW CITY 20 WOODLAWN 20 WOODLAWN 20 WOODLAWN 20 WOODLAWN 20 NEW CITY 20 ENGLEWOOD 20 NEW CITY | Unverified Partially Verified Unverified Partially Verified Unverified Partially Verified Unverified | | |
| 20-08-405-009-0000 20-08-123-029-0000 20-08-125-045-0000 20-08-125-045-0000 20-08-414-048-0000 20-28-412-045-0000 20-22-420-016-0000 20-22-330-044-0000 20-23-109-027-0000 20-16-216-018-0000 20-08-422-043-0000 20-08-422-043-0000 20-08-422-043-0000 20-08-425-025-0000 20-08-414-057-0000 20-08-414-057-0000 20-09-316-028-0000 20-09-316-028-0000 20-08-137-021-0000 20-08-131-031-0000 20-08-131-031-0000 20-08-131-031-0000 20-08-131-031-0000 20-08-131-031-0000 20-08-131-031-0000 20-08-131-031-0000 20-08-131-031-0000 20-08-131-031-0000 20-08-131-031-0000 20-08-131-031-0000 20-08-131-031-0000 20-08-131-031-0000 20-08-131-031-0000 20-08-131-031-0000 20-08-131-031-0000 20-08-131-031-0000 20-08-231-031-0000 20-08-231-031-0000 20-08-231-031-0000 20-08-325-014-0000 20-08-325-014-0000 20-08-325-014-0000 20-08-325-014-0000 20-08-325-014-0000 20-08-325-014-0000 20-08-325-014-0000 20-08-325-014-0000 20-08-325-014-0000 20-08-325-014-0000 20-08-325-014-0000 20-08-325-014-0000 20-08-325-014-0000 | 837 W 51ST ST 1236 W 50TH ST 6113 S STEWART AVE 1506 W 51ST ST 5241 S GREEN ST 6747 S RHODES AVE 6648 S EVANS AVE 6648 S EVANS AVE 6468 S UNIVERSITY AVE 5214 S MAY ST 315 W 58TH ST 5352 S HALSTED ST 937 W 51ST PL 5308 S EMERALD AVE 939 W 51ST ST 5406 S CARPENTER ST 840 W 53RD ST 815 W 51ST ST 5149 S EMERALD AVE 939 W 51ST ST 5149 S EMERALD AVE 5316 S EMERALD AVE 5318 S AVE 5311 S CARPENTER ST 5404 S LAFLIN ST 5311 S CARPENTER ST 5432 S EMERALD AVE 4803 S THROOP ST 555 W GARFIELD BLVD 5500 S ABERDEEN ST 5719 S LAFAYETTE AVE 642 W GARFIELD BLVD 610 W 54TH PL 824 W 54TH PL 824 W 54TH PL 8230 S MAY ST 6010 S WABASH AVE | Owned by City | RS-3 RS-3 RS-3 RS-3 RS-3 RS-3 RS-3 RS-3 | 20 NEW CITY 20 NEW CITY 20 ENGLEWOOD 20 NEW CITY 20 NEW CITY 20 NEW CITY 20 WOODLAWN 20 WOODLAWN 20 WOODLAWN 20 NEW CITY 20 ENGLEWOOD 20 NEW CITY 20 N | Unverified Partially Verified Unverified Partially Verified Unverified Partially Verified Unverified | | |
| 20-08-405-009-0000 20-08-123-022-0000 20-08-125-045-0000 20-08-125-045-0000 20-08-125-045-0000 20-22-2402-016-0000 20-22-230-044-0000 20-22-230-044-0000 20-16-216-018-0000 20-16-216-018-0000 20-08-406-014-0000 20-09-316-025-0000 20-08-418-057-0000 20-08-418-057-0000 20-08-418-057-0000 20-09-316-028-0000 20-09-310-018-0000 20-09-310-018-0000 20-09-310-018-0000 20-09-310-018-0000 20-09-310-018-0000 20-09-310-018-0000 20-09-310-018-0000 20-09-310-018-0000 20-09-310-018-0000 20-09-310-018-018-018-018-018-018-018-018-018-0 | 837 W 51ST ST 1236 W 50TH ST 6113 S STEWART AVE 1506 W 51ST ST 5241 S GREEN ST 6747 S RHODES AVE 6648 S EVANS AVE 6648 S EVANS AVE 6648 S EVANS AVE 5214 S MAY ST 315 W 58TH ST 315 W 58TH ST 937 W 51ST PL 5308 S EMERALD AVE 939 W 51ST ST 5406 S CARPENTER ST 840 W 53RD ST 815 W 53RD ST 815 W 53RD ST 5149 S EMERALD AVE 6429 S EVANS AVE 6429 S EVANS AVE 5102 S UNION AVE 5102 S UNION AVE 5103 S HALSTED ST 857 W 49TH PL 820 W 50TH ST 5311 S CARPENTER ST 5315 S EMERALD AVE 6429 S EVANS AVE 5102 S UNION AVE 5103 S HALSTED ST 857 W 49TH PL 820 W 50TH ST 5311 S CARPENTER ST 5325 S EMERALD AVE 6429 S EVANS AVE 6420 S EMERALD AVE 6420 M 54TH PL 8420 M 54TH PL 8420 M 54TH PL 8430 S THAROP ST 655 W GARFIELD BLVD 610 W 54TH PL 8420 M 54TH PL 8430 S MAY ST 610 S WABASH AVE 6818 S EVANS AVE | Owned by City | RS-3 RS-3 RS-3 RS-3 RS-3 RS-3 RS-3 RS-3 | 20 NEW CITY 20 WOODLAWN 20 WOODLAWN 20 WOODLAWN 20 WOODLAWN 20 WOODLAWN 20 NEW CITY 20 ENGLEWOOD 20 NEW CITY 20 NE | Unverified Partially Verified Unverified Partially Verified Unverified Partially Verified Unverified Partially Verified Unverified | | - |
| 20-08-405-009-0000 20-08-123-025-0000 20-08-125-045-0000 20-08-125-045-0000 20-08-125-045-0000 20-28-20-2016-0000 20-22-230-044-0000 20-22-3109-027-0000 20-16-216-018-0000 20-16-216-018-0000 20-08-422-043-0000 20-08-422-043-0000 20-08-425-025-0000 20-08-414-057-0000 20-08-414-057-0000 20-08-416-018-0000 20-09-316-028-0000 20-09-316-028-0000 20-08-317-021-0000 20-09-316-028-0000 20-09-316-028-0000 20-09-316-028-0000 20-09-316-028-0000 20-09-316-028-0000 20-09-316-028-0000 20-09-316-028-0000 20-09-316-028-0000 20-08-213-034-0000 20-08-213-034-0000 20-08-213-034-0000 20-08-213-034-0000 20-08-213-034-0000 20-08-213-034-0000 20-08-213-034-0000 20-08-213-034-0000 20-08-213-034-0000 20-08-213-034-0000 20-08-213-034-0000 20-08-213-034-0000 20-08-213-034-0000 20-08-213-034-0000 20-08-213-034-0000 20-08-213-034-0000 20-08-213-034-0000 20-15-107-010-0000 20-08-213-037-010-0000 20-08-2141-0000 20-08-2141-0000 20-08-2141-0000 20-08-2141-0000 20-08-2141-0000 | 837 W 51ST ST 1236 W 50TH ST 6113 S STEWART AVE 1506 W 51ST ST 5241 S GREEN ST 6747 S RHODES AVE 6648 S EVANS AVE 6648 S EVANS AVE 6648 S EVANS AVE 5214 S MAY ST 315 W 58TH ST 5352 S HALSTED ST 937 W 51ST PL 5308 S EMERALD AVE 939 W 51ST ST 5406 S CARPENTER ST 840 W 53RD ST 815 W 53RD ST 815 W 53RD ST 815 W 53RD ST 5149 S EMERALD AVE 5316 S EMERALD AVE 5317 W 49TH PL 820 W 50TH ST 5340 S LAFLIN ST 5311 S CARPENTER ST 5322 S EMERALD AVE 4803 S THROOP ST 555 W GARFIELD BLVD 5200 S ABERDEEN ST 5719 S LAFAYETTE AVE 642 W GARRIELD BLVD 610 W 54TH PL 824 W 54TH PL 824 W 54TH PL 828 S EVANS AVE 6318 S EVANS AVE 6318 S EVANS AVE | Owned by City | RS-3 RS-3 RS-3 RS-3 RS-3 RS-3 RS-3 RS-3 | 20 NEW CITY 20 WOODLAWN 20 WOODLAWN 20 WOODLAWN 20 NEW CITY 20 ENGLEWOOD 20 NEW CITY 20 NE | Unverified Verified | | - |
| 20-08-405-009-0000 20-08-123-022-0000 20-08-125-045-0000 20-08-125-045-0000 20-08-125-045-0000 20-22-2402-016-0000 20-22-230-044-0000 20-22-230-044-0000 20-16-216-018-0000 20-16-216-018-0000 20-08-406-014-0000 20-09-316-025-0000 20-08-418-057-0000 20-08-418-057-0000 20-08-418-057-0000 20-09-316-028-0000 20-09-310-018-0000 20-09-310-018-0000 20-09-310-018-0000 20-09-310-018-0000 20-09-310-018-0000 20-09-310-018-0000 20-09-310-018-0000 20-09-310-018-0000 20-09-310-018-0000 20-09-310-018-018-018-018-018-018-018-018-018-0 | 837 W 51ST ST 1236 W 50TH ST 6113 S STEWART AVE 1506 W 51ST ST 5241 S GREEN ST 6747 S RHODES AVE 6648 S EVANS AVE 6648 S EVANS AVE 6648 S EVANS AVE 5214 S MAY ST 315 W 58TH ST 315 W 58TH ST 937 W 51ST PL 5308 S EMERALD AVE 939 W 51ST ST 5406 S CARPENTER ST 840 W 53RD ST 815 W 53RD ST 815 W 53RD ST 5149 S EMERALD AVE 6429 S EVANS AVE 6429 S EVANS AVE 5102 S UNION AVE 5102 S UNION AVE 5103 S HALSTED ST 857 W 49TH PL 820 W 50TH ST 5311 S CARPENTER ST 5315 S EMERALD AVE 6429 S EVANS AVE 5102 S UNION AVE 5103 S HALSTED ST 857 W 49TH PL 820 W 50TH ST 5311 S CARPENTER ST 5325 S EMERALD AVE 6429 S EVANS AVE 6420 S EMERALD AVE 6420 M 54TH PL 8420 M 54TH PL 8420 M 54TH PL 8430 S THAROP ST 655 W GARFIELD BLVD 610 W 54TH PL 8420 M 54TH PL 8430 S MAY ST 610 S WABASH AVE 6818 S EVANS AVE | Owned by City | RS-3 RS-3 RS-3 RS-3 RS-3 RS-3 RS-3 RS-3 | 20 NEW CITY 20 WOODLAWN 20 WOODLAWN 20 WOODLAWN 20 WOODLAWN 20 WOODLAWN 20 NEW CITY 20 ENGLEWOOD 20 NEW CITY 20 NE | Unverified Partially Verified Unverified Partially Verified Unverified Partially Verified Unverified Partially Verified Unverified | | - |

| 20-08-409-001-0000 | 5201 S MAY ST | Owned by City - | RS-3 | 20 NEW CITY | Unverified | |
|------------------------------------------|--------------------------------------------|------------------------------------|--------------|-----------------------------------|------------------------------------------|-------------|
| 20-08-403-011-0000 | 5113 S CARPENTER ST | Owned by City - | B3-2 | 20 NEW CITY | Unverified | - |
| 20-08-404-012-0000 20-16-412-025-0000 | 931 W 51ST ST 6069 S LA SALLE ST | Owned by City - Owned by City - | RT-4 RS-3 | 20 NEW CITY 20 ENGLEWOOD | Unverified Unverified | - |
| 20-15-105-009-0000 | 219 E 55TH PL | Owned by City - | RM-5 | 20 WASHINGTON PARK | Partially Verified | |
| 20-15-111-004-0000 | 5610 S CALUMET AVE | Owned by City - | RM-5 | 20 WASHINGTON PARK | Partially Verified | - |
| 20-08-417-007-0000 | 5315 S ABERDEEN ST | Owned by City - | RS-3 | 20 NEW CITY | Unverified | |
| 20-08-125-031-0000 | 5028 S LAFLIN ST | Owned by City - | RT-4 | 20 NEW CITY | Unverified | - |
| 20-14-318-013-0000 | 1148 E 63RD ST | Owned by City - | PD 723 | 20 WOODLAWN | Partially Verified | 7/28/2005 - |
| 20-08-407-029-0000 | 826 W 52ND ST | Owned by City - | RS-3 | 20 NEW CITY | Unverified | - |
| 20-08-314-032-0000 | 5314 S BISHOP ST | Owned by City - | RS-3 | 20 NEW CITY | Unverified | - |
| 20-07-230-036-0000 | 5044 S ASHLAND AVE | Owned by City - Owned by City - | B3-2 RS-3 | 20 NEW CITY | Unverified Partially Verified | - |
| 20-16-220-013-0000 20-08-426-025-0000 | 5765 S PERRY AVE 5424 S MORGAN ST | Owned by City - | RS-3 | 20 WASHINGTON PARK 20 NEW CITY | Unverified | |
| 20-08-405-005-0000 | 847 W 51ST ST | Owned by City - | RS-3 | 20 NEW CITY | Partially Verified | |
| 20-08-125-042-0000 | 1512 W 51ST ST | Owned by City - | B3-2 | 20 NEW CITY | Unverified | _ |
| 20-16-220-024-0000 | 5825 S PERRY AVE | Owned by City - | RS-3 | 20 WASHINGTON PARK | Partially Verified | - |
| 20-16-200-010-0000 | 5529 S STEWART AVE | Owned by City - | RS-3 | 20 ENGLEWOOD | Unverified | |
| 20-09-317-013-0000 | 5333 S EMERALD AVE | Owned by City - | RS-3 | 20 NEW CITY | Partially Verified | - |
| 20-16-219-042-0000 | 5754 S PERRY AVE | Owned by City - | M1-1 | 20 WASHINGTON PARK | Unverified | - |
| 20-16-113-006-0000 20-16-200-007-0000 | 5715 S EMERALD AVE 5527 S STEWART AVE | Owned by City - | RS-3 RS-3 | 20 ENGLEWOOD 20 ENGLEWOOD | Partially Verified Unverified | - |
| 20-08-124-042-0000 | 5042 S JUSTINE ST | Owned by City - Owned by City - | RT-4 | 20 NEW CITY | Unverified | |
| 20-08-121-043-0000 | 1412 W 50TH ST | Owned by City - | RT-4 | 20 NEW CITY | Unverified | _ |
| 20-08-218-024-0000 | 911 W 50TH ST | Owned by City - | RS-3 | 20 NEW CITY | Unverified | |
| 20-08-111-002-0000 | 4803 S BISHOP ST | Owned by City - | RT-4 | 20 NEW CITY | Unverified | |
| 20-08-405-030-0000 | 828 W 51ST PL | Owned by City - | RS-3 | 20 NEW CITY | Unverified | |
| 20-09-301-006-0000 | 5121 S EMERALD AVE | Owned by City - | RS-3 | 20 NEW CITY | Unverified | |
| 20-08-306-001-0000 | 1259 W 51ST ST | Owned by City - | B3-2 | 20 NEW CITY | Unverified | - |
| 20-16-412-011-0000 | 6031 S LA SALLE ST 5432 S LOOMIS BLVD | Owned by City - | RS-3 | 20 ENGLEWOOD | Partially Verified | - |
| 20-08-319-031-0000 20-15-312-026-0000 | 6257 S STATE ST | Owned by City - Owned by City - | RT-4 C1-2 | 20 NEW CITY 20 WASHINGTON PARK | Partially Verified Unverified | |
| 20-09-316-034-0000 | 5332 S EMERALD AVE | Owned by City - | RS-3 | 20 NEW CITY | Unverified | |
| 20-15-111-002-0000 | 5609 S CALUMET AVE | Owned by City - | RM-5 | 20 WASHINGTON PARK | Partially Verified | _ |
| 20-16-402-016-0000 | 352 W 60TH ST | Owned by City - | RS-3 | 20 ENGLEWOOD | Unverified | - |
| 20-08-214-045-0000 | 1142 W 51ST ST | Owned by City - | B3-2 | 20 NEW CITY | Unverified | |
| 20-08-113-052-0000 | 4802 S THROOP ST | Owned by City - | RS-3 | 20 NEW CITY | Unverified | - |
| 20-08-116-023-0000 | 4910 S JUSTINE ST | Owned by City - | RT-4 | 20 NEW CITY | Unverified | - |
| 20-08-302-026-0000 | 5114 S BISHOP ST | Owned by City - | RS-3 | 20 NEW CITY | Unverified | - |
| 20-09-113-028-0000 20-15-306-018-0000 | 5032 S UNION AVE 19 E 60TH ST | Owned by City - Owned by City - | RS-3 RT-4 | 20 NEW CITY 20 WASHINGTON PARK | Unverified Unverified | - |
| 20-08-214-022-0000 | 1148 W 51ST ST | Owned by City - | B3-2 | 20 NEW CITY | Unverified | |
| 20-15-305-006-0000 | 5915 S CALUMET AVE | Owned by City - | RM-5 | 20 WASHINGTON PARK | Partially Verified | _ |
| 20-16-212-006-0000 | 5719 S WENTWORTH AVE | Owned by City - | C1-1 | 20 ENGLEWOOD | Partially Verified | - |
| 20-09-328-019-0000 | 5440 S UNION AVE | Owned by City - | RS-3 | 20 NEW CITY | Unverified | |
| 20-16-100-018-0000 | 5603 S HALSTED ST | Owned by City - | C2-2 | 20 ENGLEWOOD | Unverified | |
| 20-09-324-008-0000 | 747 W 54TH ST | Owned by City - | RS-3 | 20 NEW CITY | Partially Verified | |
| 20-08-416-020-0000 | 5351 S MAY ST | Owned by City - | RS-3 | 20 NEW CITY | Unverified | - |
| 20-15-113-021-0000 20-08-403-028-0000 | 5707 S WABASH AVE 5100 S CARPENTER ST | Owned by City - Owned by City - | RT-4 B3-2 | 20 WASHINGTON PARK 20 NEW CITY | Partially Verified Partially Verified | - |
| 20-16-102-003-0000 | 655 W GARFIELD BLVD | Owned by City - | RT-4 | 20 ENGLEWOOD | Unverified | |
| 20-08-302-017-0000 | 5139 S LAFLIN ST | Owned by City - | RS-3 | 20 NEW CITY | Unverified | _ |
| 20-08-407-013-0000 | 823 W 51ST PL | Owned by City - | RS-3 | 20 NEW CITY | Unverified | - |
| 20-09-316-037-0000 | 5340 S EMERALD AVE | Owned by City - | RS-3 | 20 NEW CITY | Partially Verified | |
| 20-16-219-050-0000 | 146 W 59TH ST | Owned by City - | RS-3 | 20 ENGLEWOOD | Partially Verified | |
| 20-08-407-017-0000 | 856 W 52ND ST | Owned by City - | RS-3 | 20 NEW CITY | Unverified | - |
| 20-08-216-026-0000 | 5018 S CARPENTER ST | Owned by City - | RS-3 | 20 NEW CITY | Unverified | - |
| 20-08-407-025-0000 20-08-124-023-0000 | 838 W 52ND ST 5053 S ASHLAND AVE | Owned by City - Owned by City - | RS-3 B3-2 | 20 NEW CITY 20 NEW CITY | Partially Verified Unverified | - |
| 20-08-407-012-0000 | 825 W 51ST PL | Owned by City - | RS-3 | 20 NEW CITY | Unverified | |
| 20-08-428-044-0000 | 5416 S HALSTED ST | Owned by City - | B3-2 | 20 NEW CITY | Unverified | |
| 20-08-430-008-0000 | 821 W 54TH PL | Owned by City - | RS-3 | 20 NEW CITY | Unverified | |
| 20-15-306-009-0000 | 6029 S STATE ST | Owned by City - | B1-2 | 20 WASHINGTON PARK | Unverified | |
| 20-16-404-031-0000 | 5936 S LA SALLE ST | Owned by City - | RS-3 | 20 ENGLEWOOD | Partially Verified | - |
| 20-15-308-010-0000 20-08-216-002-0000 | 6014 S INDIANA AVE | Owned by City - | RM-5 | 20 WASHINGTON PARK 20 NEW CITY | Unverified | - |
| 20-16-115-008-0000 | 5003 S ABERDEEN ST 5717 S LOWE AVE | Owned by City - Owned by City - | RS-3 RS-3 | 20 NEW CITY 20 ENGLEWOOD | Unverified Partially Verified | - |
| 20-08-405-014-0000 | 825 W 51ST ST | Owned by City - | RS-3 | 20 NEW CITY | Unverified | |
| 20-08-117-022-0000 | 4910 S LAFLIN ST | Owned by City - | RT-4 | 20 NEW CITY | Unverified | _ |
| 20-08-123-030-0000 | 1234 W 50TH ST | Owned by City - | RS-3 | 20 NEW CITY | Unverified | |
| 20-16-415-013-0000 | 350 W 61ST PL | Owned by City - | RS-3 | 20 ENGLEWOOD | Partially Verified | |
| 20-16-101-047-0000 | 5540 S UNION AVE | Owned by City - | RS-3 | 20 ENGLEWOOD | Unverified | - |
| 20-15-307-001-0000 | 6001 S WABASH AVE | Owned by City - | RT-4 | 20 WASHINGTON PARK | Unverified | - |
| 20-15-301-003-0000 20-16-412-037-0000 | 5915 S WABASH AVE 6005 S LA SALLE ST | Owned by City - Owned by City - | RT-4 | 20 WASHINGTON PARK | Unverified Unverified | - |
| 20-16-412-037-0000 | 5803 S LA SALLE ST | Owned by City - | RS-3 RS-3 | 20 ENGLEWOOD 20 ENGLEWOOD | Partially Verified | |
| 20-22-205-024-0000 | 6314 S LANGLEY AVE | Owned by City - | RT-4 | 20 WOODLAWN | Unverified | - |
| 20-08-216-005-0000 | 5011 S ABERDEEN ST | Owned by City - | RS-3 | 20 NEW CITY | Unverified | _ |
| 20-22-227-032-0000 | 6616 S ST LAWRENCE AVE | Owned by City - | RT-4 | 20 WOODLAWN | Unverified | - |
| 20-08-417-005-0000 | 5311 S ABERDEEN ST | Owned by City - | RS-3 | 20 NEW CITY | Unverified | |
| 20-16-102-001-0000 | 659 W GARFIELD BLVD | Owned by City - | RT-4 | 20 ENGLEWOOD | Unverified | |
| 20-08-414-039-0000 | 5213 S GREEN ST | Owned by City - | RS-3 | 20 NEW CITY | Unverified | - |
| 20-22-104-009-0000 | 6633 S STATE ST | Owned by City - | C1-2 RS-3 | 20 GREATER GRAND CROSSING | Unverified Partially Verified | - |
| 20-16-405-041-0000 20-08-409-046-0000 | 5920 S LAFAYETTE AVE 5256 S ABERDEEN ST | Owned by City - Owned by City - | RS-3 RS-3 | 20 WASHINGTON PARK 20 NEW CITY | Unverified | - |
| 20-15-303-007-0000 | 5913 S INDIANA AVE | Owned by City - | RM-5 | 20 WASHINGTON PARK | Unverified | - |
| 20-08-303-018-0000 | 5133 S BISHOP ST | Owned by City - | RS-3 | 20 NEW CITY | Unverified | - |
| 20-08-407-034-0000 | 814 W 52ND ST | Owned by City - | RS-3 | 20 NEW CITY | Unverified | - |
| 20-16-406-035-0000 | 5926 S STATE ST | Owned by City - | C1-2 | 20 WASHINGTON PARK | Unverified | - |
| 20-08-428-049-0000 | 811 W 54TH ST | Owned by City - | B3-2 | 20 NEW CITY | Unverified | - |
| 20-16-218-040-0000 | 5768 S LA SALLE ST | Owned by City - | RS-3 | 20 ENGLEWOOD | Unverified | - |
| 20-09-111-015-0000 | 735 W 49TH PL | Owned by City - | RS-3 RS-3 | 20 NEW CITY 20 NEW CITY | Partially Verified | - |
| 20-09-316-026-0000 20-08-217-014-0000 | 5312 S EMERALD AVE 5035 S CARPENTER ST | Owned by City - Owned by City - | RS-3 | 20 NEW CITY 20 NEW CITY | Unverified Unverified | |
| 20-09-308-033-0000 | 5234 S EMERALD AVE | Owned by City - | RS-3 | 20 NEW CITY | Unverified | |
| 20-08-124-047-0000 | 1534 W 51ST ST | Owned by City - | B3-2 | 20 NEW CITY | Unverified | _ |
| 20-16-218-050-0000 | 5830 S LA SALLE ST | Owned by City - | RS-3 | 20 ENGLEWOOD | Partially Verified | |
| 20-16-415-008-0000 | 6121 S STEWART AVE | Owned by City - | RS-3 | 20 ENGLEWOOD | Partially Verified | - |
| 20-22-206-002-0000 | 707 E 63RD ST | Owned by City - | B3-3 | 20 WOODLAWN | Partially Verified | - |
| 20-08-409-045-0000 | 5254 S ABERDEEN ST | Owned by City - | RS-3 | 20 NEW CITY | Unverified | - |
| 20-22-402-004-0000 | 6715 S RHODES AVE | Owned by City - | RS-3 | 20 WOODLAWN | Partially Verified | - |

| 20-16-219-024-0000 | | | | | | | | |
|-------------------------------------------------------------------------------------------------------------------------------------------------------------------------------------------------------------------------------------------------------------------------------------------------------------------------------------------------------------------------------------------------------------------------------------------------------------------------------------------------------------------------------------------------------------------------------------------------------------------------------------------------------------------------------------------------------------------------------------------------------------------------------------------------------------------------------------------------------------------------------------------------------------------------------------------------------------------------------------------------------------------------------------------------------------------------------------------------------------------------------------------------------------------------------------------------------------------------------------------------------|----------------------------------------------------------------------------------------------------------------------------------------------------------------------------------------------------------------------------------------------------------------------------------------------------------------------------------------------------------------------------------------------------------------------------------------------------------------------------------------------------------------------------------------------------------------------------------------------------------------------------------------------------------------------------------------------------------------------------------------------------------------------------------------------------------------------------------------------------------------------------------------------------------------------------------------------------------------------------------------------------------------------------------------------------------------------------------------------------------------------------------------------------------------------------------------------------------------------------------------------------------------------------------------------------------------------------------------------------------------------------------------------------------------------------------------------------------------------------------------------------------------------------------|-------------------------------------------------------------------------------------------------------------------------------------------------------------------------------------------------------------------------------------------------------------------------------------------------------------------------------------------------------------------------------------------------------------------------------------------------------------------------------------------------------------------------------------------------------------------------------------------------------------------------------------------------------------------------------------------------------------------------------------------------------------------------------------------------------------------------------------------------------------------------------------------------------------------------------------------------------------------------------------------------------------------------------------------------------------------------------------------------------------------------------------------------------------------------------------------------------------------------------------------------------------------------------------------------------------------------------------------------------------------------------------------------------------------------------------------------------------------------------------------------------------------------------------------------------------------------------------------------------------------------------------------------------------------------------------------------------------------------------------------------|---------------------------------------------------------------|-----------------------------------------------------------------------------------------------------------------------------------------------------------------------------------------------------------------------------|--------------------------------------------------------------------------------------------------------------------------------------------------------------------------------------------------------------------------------------------------------------------------------------------------------------------------------------------------------------------------------------------------------------------------------------------------------------------------------------------------------------------------------------------------------------------------------------------------------------------------------------------------------------------------------------------------------------------------------------------------------------------------------------------------------------------------------------------------------------------------------------------------------------------------------------------------------------------------------------------------------------------------------------------------------------------------------------------------------------------------------------------------------------------------------------------------------------------------------------------------------------------------------------------------------------------------------------------------------------------------------------------------------------------------------------------------------------------------------------------------------------------------------------------------------------------------------------------------------------------------------------------------------------------------------------------------------------------------------------------------------------------------------------------------------------------------------------------------------------------------------------------------------------------------------------------------------------------------------------------------------------------------------------------------------------------------------------------------------------------------------|-----------------------------------------------------------------------------------------------------------------------------------------------------------------------------------------------------------------------------------------------------------------------------------------------------------------------------------------------------------------------------------------------------------------------------------------------------------------------------------------------------------------------------------------------------------------------------------------------------------------------------------------------------------------------------------------------------------------------------------------------------------------------------------------------------------------------------------------------------------------------------------|---------------------------------------|---|
| | 5825 S LA SALLE ST | Owned by City | - | RS-3 | 20 ENGLEWOOD | Unverified | - | - |
| 20-15-304-025-0000 | 5915 S CALUMET AVE | Owned by City | - | RM-5 | 20 WASHINGTON PARK | Partially Verified | - | - |
| 20-15-124-023-0000 | 5828 S DR MARTIN LUTHER KING JR DR | Owned by City | - | RM-5 | 20 WASHINGTON PARK | Partially Verified | - | - |
| 20-08-216-024-0000 | 5012 S CARPENTER ST | | - | RS-3 | 20 NEW CITY | Unverified | _ | _ |
| 20-08-309-044-0000 | 5258 S LAFLIN ST | | | RS-3 | 20 NEW CITY | Unverified | _ | _ |
| 20-16-102-002-0000 | 657 W GARFIELD BLVD | | _ | RT-4 | 20 ENGLEWOOD | Unverified | | |
| | | Owned by city | - | | | | - | - |
| 20-09-111-032-0000 | 704 W 50TH ST | Owned by City | - | RS-3 | 20 NEW CITY | Unverified | - | - |
| 20-17-207-011-0000 | 5545 S GREEN ST | Owned by City | - | RS-3 | 20 ENGLEWOOD | Partially Verified | - | - |
| 20-15-124-001-0000 | 5810 S CALUMET AVE | Owned by City | - | RM-5 | 20 WASHINGTON PARK | Partially Verified | - | - |
| 20-08-116-025-0000 | 4914 S JUSTINE ST | Owned by City | - | RT-4 | 20 NEW CITY | Unverified | - | - |
| 20-15-312-020-0000 | 6241 S STATE ST | Owned by City | - | C1-2 | 20 WASHINGTON PARK | Unverified | = | - |
| 20-16-218-031-0000 | 5744 S LA SALLE ST | Owned by City | - | RS-3 | 20 ENGLEWOOD | Partially Verified | - | - |
| 20-21-210-025-0000 | 6544 S YALE AVE | Owned by City | - | RT-4 | 20 ENGLEWOOD | Partially Verified | - | - |
| 20-08-217-038-0000 | 1022 W 51ST ST | | _ | B3-2 | 20 NEW CITY | Unverified | _ | _ |
| 20-09-316-007-0000 | 5317 S HALSTED ST | Owned by City | _ | C1-2 | 20 NEW CITY | Unverified | _ | _ |
| 20-15-116-004-0000 | | | | RM-5 | 20 WASHINGTON PARK | | | |
| | 5717 S INDIANA AVE | Owned by City | - | | | Partially Verified | - | - |
| 20-17-217-031-0000 | 5434 S ABERDEEN ST | Owned by City | - | RS-3 | 20 NEW CITY | Partially Verified | - | - |
| 20-16-409-024-0000 | 324 W 61ST ST | | - | RS-3 | 20 ENGLEWOOD | Partially Verified | - | - |
| 20-16-212-005-0000 | 5717 S WENTWORTH AVE | Owned by City | - | C1-1 | 20 ENGLEWOOD | Partially Verified | - | - |
| 20-08-407-021-0000 | 846 W 52ND ST | Owned by City | - | RS-3 | 20 NEW CITY | Unverified | - | - |
| 20-08-428-042-0000 | 5408 S HALSTED ST | Owned by City | - | B3-2 | 20 NEW CITY | Unverified | - | - |
| 20-08-419-037-0000 | 5304 S PEORIA ST | Owned by City | - | RS-3 | 20 NEW CITY | Unverified | - | _ |
| 20-08-426-029-0000 | 5440 S MORGAN ST | Owned by City | _ | RS-3 | 20 NEW CITY | Unverified | _ | _ |
| 20-08-315-008-0000 | 5315 S BISHOP ST | Owned by City | _ | RS-3 | 20 NEW CITY | Partially Verified | _ | _ |
| | | | | | | | | |
| 20-08-125-043-0000 | 1510 W 51ST ST | Owned by City | - | B3-2 | 20 NEW CITY | Unverified | - | - |
| 20-08-407-041-0000 | 5148 S HALSTED ST | Owned by City | - | B3-2 | 20 NEW CITY | Unverified | - | - |
| 20-08-315-004-0000 | 5307 S BISHOP ST | Owned by City | - | RS-3 | 20 NEW CITY | Unverified | - | - |
| 20-08-407-019-0000 | 852 W 52ND ST | Owned by City | - | RS-3 | 20 NEW CITY | Unverified | - | - |
| 20-08-313-026-0000 | 5304 S LAFLIN ST | Owned by City | - | RS-3 | 20 NEW CITY | Unverified | - | _ |
| 20-08-311-003-0000 | 5205 S BISHOP ST | | _ | RS-3 | 20 NEW CITY | Unverified | = | _ |
| | 5303 S ABERDEEN ST | | - | | | Unverified | | - |
| 20-08-417-002-0000 | | Owned by city | | RS-3 | 20 NEW CITY | | - | - |
| 20-16-405-031-0000 | 37 W 59TH ST | Owned by City | - | C1-2 | 20 WASHINGTON PARK | Unverified | - | - |
| 20-08-216-010-0000 | 5025 S ABERDEEN ST | Owned by City | - | RS-3 | 20 NEW CITY | Unverified | - | - |
| 20-15-111-016-0000 | 5626 S CALUMET AVE | Owned by City | - | RM-5 | 20 WASHINGTON PARK | Unverified | - | - |
| 20-09-328-003-0000 | 747 W 54TH PL | | - | B3-2 | 20 NEW CITY | Partially Verified | = | - |
| 20-09-113-026-0000 | 5034 S UNION AVE | Owned by City | | RS-3 | 20 NEW CITY | Unverified | - | _ |
| 20-09-324-011-0000 | 739 W 54TH ST | Owned by City | _ | RS-3 | 20 NEW CITY | Unverified | = | _ |
| | | | | | | | | |
| 20-08-213-014-0000 | 825 W 49TH PL | Owned by City | - | RS-3 | 20 NEW CITY | Unverified | - | - |
| 20-09-309-014-0000 | 5233 S EMERALD AVE | | - | RS-3 | 20 NEW CITY | Partially Verified | - | - |
| 20-09-329-038-0000 | 618 W GARFIELD BLVD | Owned by City | - | RS-3 | 20 NEW CITY | Unverified | - | - |
| 20-22-204-019-0000 | 6349 S ST LAWRENCE AVE | Owned by City | - | RT-4 | 20 WOODLAWN | Partially Verified | - | - |
| 20-08-405-013-0000 | 829 W 51ST ST | Owned by City | - | RS-3 | 20 NEW CITY | Partially Verified | - | - |
| 20-08-122-032-0000 | 1342 W 50TH ST | | _ | RT-4 | 20 NEW CITY | Unverified | = | _ |
| 20-09-325-010-0000 | 620 W 54TH PL | Owned by City | | RS-3 | 20 NEW CITY | Unverified | | |
| | | | - | | | | - | - |
| 20-16-102-065-0000 | 5602 S LOWE AVE | Owned by City | - | RS-3 | 20 ENGLEWOOD | Unverified | - | - |
| 20-08-310-005-0000 | 5215 S LAFLIN ST | Owned by City | - | RS-3 | 20 NEW CITY | Partially Verified | - | - |
| 20-15-310-025-0000 | 6032 S CALUMET AVE | Owned by City | - | RM-5 | 20 WASHINGTON PARK | Unverified | - | - |
| 20-15-123-015-0000 | 5818 S CALUMET AVE | Owned by City | - | RM-5 | 20 WASHINGTON PARK | Partially Verified | - | - |
| 20-08-319-019-0000 | 5404 S LOOMIS BLVD | Owned by City | - | RT-4 | 20 NEW CITY | Partially Verified | - | - |
| 20-16-407-002-0000 | 355 W 60TH ST | Owned by City | - | RS-3 | 20 ENGLEWOOD | Partially Verified | - | - |
| 20-15-316-018-0000 | 6233 S PRAIRIE AVE | Owned by City | _ | RM-5 | 20 WASHINGTON PARK | Unverified | - | _ |
| | | | | | | | | |
| 20-15-105-016-0000 | 220 E 56TH ST | Owned by City | - | RM-5 | 20 WASHINGTON PARK | Partially Verified | - | - |
| 20-21-116-040-0000 | 6558 S UNION AVE | Owned by City | - | RT-4 | 20 ENGLEWOOD | Partially Verified | - | - |
| 20-08-219-019-0000 | 856 W 50TH PL | Owned by City | - | RS-3 | 20 NEW CITY | Unverified | - | - |
| | | | | | | | | |
| 20-08-314-016-0000 | 5339 S LAFLIN ST | Owned by City | - | RS-3 | 20 NEW CITY | Unverified | - | - |
| 20-08-314-016-0000 20-08-404-011-0000 | 5339 S LAFLIN ST 933 W 51ST ST | | - | RS-3 RT-4 | 20 NEW CITY 20 NEW CITY | Unverified Unverified | - | - |
| | | | - - | | | | • | - |
| 20-08-404-011-0000 | 933 W 51ST ST | Owned by City Owned by City | - | RT-4 | 20 NEW CITY | Unverified | - | - |
| 20-08-404-011-0000 20-08-315-022-0000 20-15-109-051-0000 | 933 W 51ST ST 5343 S BISHOP ST 5644 S INDIANA AVE | Owned by City Owned by City Owned by City | - - - | RT-4 RS-3 RM-5 | 20 NEW CITY 20 NEW CITY 20 WASHINGTON PARK | Unverified Unverified Unverified | | - |
| 20-08-404-011-0000 20-08-315-022-0000 20-15-109-051-0000 20-22-105-046-0000 | 933 W 51ST ST 5343 S BISHOP ST 5644 S INDIANA AVE 6638 S MICHIGAN AVE | Owned by City Owned by City Owned by City Owned by City | - - - | RT-4 RS-3 RM-5 RS-3 | 20 NEW CITY 20 NEW CITY 20 WASHINGTON PARK 20 GREATER GRAND CROSSING | Unverified Unverified Unverified Partially Verified | - | - |
| 20-08-404-011-0000 20-08-315-022-0000 20-15-109-051-0000 20-22-105-046-0000 20-09-316-013-0000 | 933 W 51ST ST 5343 S BISHOP ST 5644 S INDIANA AVE 6638 S MICHIGAN AVE 5333 S HALSTED ST | Owned by City Owned by City Owned by City Owned by City Owned by City | - - - - | RT-4 RS-3 RM-5 RS-3 C1-2 | 20 NEW CITY 20 NEW CITY 20 WASHINGTON PARK 20 GREATER GRAND CROSSING 20 NEW CITY | Unverified Unverified Unverified Partially Verified Unverified | - - - - - | - |
| 20-08-404-011-0000 20-08-315-022-0000 20-15-109-051-0000 20-22-105-046-0000 20-09-316-013-0000 20-16-209-014-0000 | 933 W 51ST ST 5343 S BISHOP ST 5644 S INDIANA AVE 6638 S MICHIGAN AVE 5333 S HALSTED ST 330 W 58TH ST | Owned by City Owned by City Owned by City Owned by City Owned by City Owned by City | - - - | RT-4 RS-3 RM-5 RS-3 C1-2 RS-3 | 20 NEW CITY 20 NEW CITY 20 WASHINGTON PARK 20 GREATER GRAND CROSSING 20 NEW CITY 20 ENGLEWOOD | Unverified Unverified Unverified Partially Verified Unverified Unverified | - - - - - - - | - |
| 20-08-404-011-0000 20-08-315-022-0000 20-15-109-051-0000 20-22-105-046-0000 20-09-316-013-0000 20-09-113-037-0000 | 933 W 51ST ST 5343 S BISHOP ST 5644 S INDIANA AVE 6638 S MICHIGAN AVE 5333 S HALSTED ST 330 W 58TH ST 722 W 51ST ST | Owned by City Owned by City Owned by City Owned by City Owned by City Owned by City Owned by City | - - - | RT-4 RS-3 RM-5 RS-3 C1-2 RS-3 RS-3 | 20 NEW CITY 20 NEW CITY 20 WASHINGTON PARK 20 GREATER GRAND CROSSING 20 NEW CITY 20 ENGLEWOOD 20 NEW CITY | Unverified Unverified Unverified Partially Verified Unverified Unverified Partially Verified | · · · · · · · · · · · · · · · · · · · | - |
| 20-08-404-011-0000 20-08-315-022-0000 20-15-109-051-0000 20-22-105-046-0000 20-09-316-013-0000 20-16-209-014-0000 | 933 W 51ST ST 5343 S BISHOP ST 5644 S INDIANA AVE 6638 S MICHIGAN AVE 5333 S HALSTED ST 330 W 58TH ST | Owned by City Owned by City Owned by City Owned by City Owned by City Owned by City | - - - | RT-4 RS-3 RM-5 RS-3 C1-2 RS-3 RS-3 RT-4 | 20 NEW CITY 20 NEW CITY 20 WASHINGTON PARK 20 GREATER GRAND CROSSING 20 NEW CITY 20 ENGLEWOOD 20 NEW CITY 20 ENGLEWOOD | Unverified Unverified Unverified Partially Verified Unverified Unverified | | - |
| 20-08-404-011-0000 20-08-315-022-0000 20-15-109-051-0000 20-22-105-046-0000 20-09-316-013-0000 20-09-113-037-0000 | 933 W 51ST ST 5343 S BISHOP ST 5644 S INDIANA AVE 6638 S MICHIGAN AVE 5333 S HALSTED ST 330 W 58TH ST 722 W 51ST ST | Owned by City Owned by City Owned by City Owned by City Owned by City Owned by City Owned by City | - - - | RT-4 RS-3 RM-5 RS-3 C1-2 RS-3 RS-3 | 20 NEW CITY 20 NEW CITY 20 WASHINGTON PARK 20 GREATER GRAND CROSSING 20 NEW CITY 20 ENGLEWOOD 20 NEW CITY | Unverified Unverified Unverified Partially Verified Unverified Unverified Partially Verified | | - |
| 20-08-404-011-0000 20-08-315-022-0000 20-15-109-051-0000 20-22-105-046-0000 20-09-316-013-0000 20-16-209-014-0000 20-09-113-037-0000 20-21-116-039-0000 | 933 W 51ST ST 5343 S BISHOP ST 5644 S INDIANA AVE 6638 S MICHIGAN AVE 5333 S HALSTED ST 330 W 58TH ST 722 W 51ST ST 6556 S UNION AVE | Owned by City Owned by City | - - - | RT-4 RS-3 RM-5 RS-3 C1-2 RS-3 RS-3 RT-4 | 20 NEW CITY 20 NEW CITY 20 WASHINGTON PARK 20 GREATER GRAND CROSSING 20 NEW CITY 20 ENGLEWOOD 20 NEW CITY 20 ENGLEWOOD | Unverified Unverified Unverified Partially Verified Unverified Unverified Partially Verified Partially Verified | | - |
| 20-08-404-011-0000 20-08-315-022-0000 20-15-109-051-0000 20-22-105-046-0000 20-09-316-013-0000 20-09-113-037-0000 20-21-116-039-0000 20-15-114-005-0000 | 933 W 51ST ST 5343 S BISHOP ST 5644 S INDIANA AVE 6638 S MICHIGAN AVE 5333 S HALSTED ST 330 W 58TH ST 722 W 51ST ST 6556 S UNION AVE 5724 S MICHIGAN AVE | Owned by City Owned by City | - - - | RT-4 RS-3 RM-5 RS-3 C1-2 RS-3 RS-3 RT-4 RM-5 | 20 NEW CITY 20 NEW CITY 20 WASHINGTON PARK 20 GREATER GRAND CROSSING 20 NEW CITY 20 ENGLEWOOD 20 NEW CITY 20 ENGLEWOOD 20 WASHINGTON PARK | Unverified Unverified Unverified Partially Verified Unverified Partially Verified Partially Verified Partially Verified Partially Verified | | - |
| 20-08-404-011-0000 20-08-315-022-0000 20-15-109-051-0000 20-22-105-046-0000 20-09-316-013-0000 20-19-13-037-0000 20-15-114-005-0000 20-15-114-005-0000 20-09-112-002-0000 20-09-112-002-0000 | 933 W 51ST ST 5343 S BISHOP ST 5644 S INDIANA AVE 6638 S MICHIGAN AVE 5333 S HALSTED ST 330 W 58TH ST 722 W 51ST ST 6556 S UNION AVE 5724 S MICHIGAN AVE 728 W 54TH PL 5003 S HALSTED ST | Owned by City Owned by City | - - - | RT-4 RS-3 RM-5 RS-3 C1-2 RS-3 RS-3 RT-4 RM-5 RS-3 B3-2 | 20 NEW CITY 20 NEW CITY 20 WASHINGTON PARK 20 GREATER GRAND CROSSING 20 NEW CITY 20 ENGLEWOOD 20 NEW CITY 20 ENGLEWOOD 20 WASHINGTON PARK 20 NEW CITY 20 ENGLEWOOD | Unverified Unverified Unverified Partially Verified Unverified Partially Verified Partially Verified Partially Verified Unverified Unverified | | - |
| 20-08-404-011-0000 20-08-315-022-0000 20-15-109-051-0000 20-22-105-046-0000 20-09-316-013-0000 20-09-113-037-0000 20-09-113-037-0000 20-113-116-039-0000 20-09-324-029-0000 20-09-112-002-0000 20-08-123-031-0000 | 933 W 51ST ST 5343 S BISHOP ST 5644 S INDIANA AVE 6638 S MICHIGAN AVE 5333 S HALSTED ST 330 W 58TH ST 722 W 51ST ST 6556 S UNION AVE 5724 S MICHIGAN AVE 728 W 54TH PL 5003 S HALSTED ST 1232 W 50TH ST | Owned by City Owned by City | - - - - - - - - - - - - - | RT-4 RS-3 RM-5 RS-3 C1-2 RS-3 RS-3 RT-4 RM-5 RS-3 B3-2 RS-3 | 20 NEW CITY 20 NEW CITY 20 WASHINGTON PARK 20 GREATER GRAND CROSSING 20 NEW CITY 20 ENGLEWOOD 20 NEW CITY 20 ENGLEWOOD 20 WASHINGTON PARK 20 NEW CITY 20 NEW CITY 20 NEW CITY 20 NEW CITY | Unverified Unverified Partially Verified Unverified Unverified Unverified Partially Verified Partially Verified Unverified Unverified Unverified | | |
| 20-08-404-011-0000 20-08-315-022-0000 20-15-109-051-0000 20-22-105-046-0000 20-09-316-013-0000 20-09-113-037-0000 20-113-037-0000 20-113-039-0000 20-09-112-005-0000 20-09-112-005-0000 20-09-112-002-0000 20-09-113-031-0000 | 933 W 51ST ST 5343 S BISHOP ST 5644 S INDIANA AVE 6638 S MICHIGAN AVE 5333 S HALSTED ST 330 W 58TH ST 722 W 51ST ST 6556 S UNION AVE 5724 S MICHIGAN AVE 728 W 54TH PL 5003 S HALSTED ST 1232 W 50TH ST 742 W 51ST ST | Owned by City | - - - | RT-4 RS-3 RM-5 RS-3 C1-2 RS-3 RS-3 RT-4 RM-5 RS-3 B3-2 RS-3 C1-2 | 20 NEW CITY 20 NEW CITY 20 WASHINGTON PARK 20 GREATER GRAND CROSSING 20 NEW CITY 20 ENGLEWOOD 20 NEW CITY 20 ENGLEWOOD 20 WASHINGTON PARK 20 NEW CITY | Unverified Unverified Unverified Partially Verified Unverified Unverified Partially Verified Partially Verified Partially Verified Unverified Unverified Unverified Unverified Partially Verified Partially Verified | | |
| 20-08-404-011-0000 20-08-315-022-0000 20-15-109-051-0000 20-22-105-046-0000 20-09-316-013-0000 20-09-113-037-0000 20-15-114-005-0000 20-15-114-005-0000 20-09-112-002-0000 20-09-112-002-0000 20-08-123-031-0000 20-09-112-002-0000 20-08-123-031-0000 20-08-123-031-0000 20-08-420-025-0000 | 933 W 51ST ST 5343 S BISHOP ST 5644 S INDIANA AVE 6638 S MICHIGAN AVE 5333 S HALSTED ST 330 W 58TH ST 722 W 51ST ST 6556 S UNION AVE 5724 S MICHIGAN AVE 728 W 54TH PL 5003 S HALSTED ST 1232 W 50TH ST 724 W 50TH ST 724 W 53TR D FL | Owned by City | - - - - - - - - - - - - - | RT-4 RS-3 RM-5 RS-3 C1-2 RS-3 RS-3 RT-4 RM-5 RS-3 B3-2 RS-3 C1-2 RS-3 | 20 NEW CITY 20 NEW CITY 20 WASHINGTON PARK 20 GREATER GRAND CROSSING 20 NEW CITY 20 ENGLEWOOD 20 NEW CITY 20 ENGLEWOOD 20 WASHINGTON PARK 20 NEW CITY | Unverified Unverified Unverified Partially Verified Unverified Unverified Partially Verified Partially Verified Partially Verified Unverified Unverified Unverified Unverified Unverified Unverified Partially Verified Partially Verified | | |
| 20-08-404-011-0000 20-08-315-022-0000 20-15-109-051-0000 20-22-105-046-0000 20-09-316-013-0000 20-09-316-013-0000 20-09-113-037-0000 20-113-037-0000 20-09-324-029-0000 20-09-112-002-0000 20-09-113-032-0000 20-09-113-029-0000 20-09-113-029-0000 20-08-123-031-0000 20-09-105-0010-0000 | 933 W 51ST ST 5343 S BISHOP ST 5644 S INDIANA AVE 6638 S MICHIGAN AVE 5333 S HALSTED ST 330 W 58TH ST 722 W 51ST ST 6556 S UNION AVE 5724 S MICHIGAN AVE 728 W 54TH PL 5003 S HALSTED ST 1232 W 50TH ST 742 W 51ST ST 836 W 53RD PL 633 E 63RD ST | Owned by City | - - - - - - - - - - - - - | RT-4 RS-3 RM-5 RS-3 C1-2 RS-3 RT-4 RM-5 RS-3 RS-3 RS-3 RS-3 RS-3 RS-3 RS-3 RS-3 | 20 NEW CITY 20 NEW CITY 20 WASHINGTON PARK 20 GREATER GRAND CROSSING 20 NEW CITY 20 ENGLEWOOD 20 NEW CITY 20 ENGLEWOOD 20 WASHINGTON PARK 20 NEW CITY | Unverified Unverified Unverified Unverified Unverified Unverified Unverified Partially Verified Partially Verified Partially Verified Unverified Unverified Unverified Unverified Unverified Partially Verified Partially Verified Partially Verified | | |
| 20-08-404-011-0000 20-08-315-022-0000 20-15-109-051-0000 20-22-105-046-0000 20-09-316-013-0000 20-09-113-037-0000 20-21-116-039-0000 20-09-112-005-0000 20-09-112-002-0000 20-09-112-002-0000 20-09-113-037-0000 20-08-123-031-0000 20-08-123-0000 20-08-123-10000 20-08-123-10000 20-08-123-10000 20-08-123-10000 | 933 W 51ST ST 5343 S BISHOP ST 5644 S INDIANA AVE 6638 S MICHIGAN AVE 5333 S HALSTED ST 330 W 58TH ST 722 W 51ST ST 6556 S UNION AVE 5724 S MICHIGAN AVE 728 W 54TH PL 5003 S HALSTED ST 1232 W 50TH ST 742 W 51ST ST 636 G SABO PL 633 E 63RD ST 5726 S WABASH AVE | Owned by City | - - - - - - - - - - - - - | RT-4 RS-3 RM-5 RS-3 C1-2 RS-3 RS-3 RT-4 RM-5 RS-3 RS-3 RS-3 RS-3 RS-3 RS-3 RS-3 RT-4 | 20 NEW CITY 20 NEW CITY 20 WASHINGTON PARK 20 GREATER GRAND CROSSING 20 NEW CITY 20 ENGLEWOOD 20 NEW CITY 20 ENGLEWOOD 20 WASHINGTON PARK 20 NEW CITY 20 WOODLAWN 20 WASHINGTON PARK | Unverified Unverified Unverified Partially Verified Unverified Partially Verified Partially Verified Partially Verified Unverified Unverified Unverified Partially Verified Partially Verified Partially Verified Unverified Unverified Unverified Unverified Unverified Unverified Unverified | | |
| 20-08-404-011-0000 20-08-315-022-0000 20-15-109-051-0000 20-22-105-046-0000 20-09-316-013-0000 20-09-316-013-0000 20-09-113-037-0000 20-113-037-0000 20-09-324-029-0000 20-09-112-002-0000 20-09-113-032-0000 20-09-113-029-0000 20-09-113-029-0000 20-08-123-031-0000 20-09-105-0010-0000 | 933 W 51ST ST 5343 S BISHOP ST 5644 S INDIANA AVE 6638 S MICHIGAN AVE 5333 S HALSTED ST 330 W 58TH ST 722 W 51ST ST 6556 S UNION AVE 5724 S MICHIGAN AVE 728 W 54TH PL 5003 S HALSTED ST 1232 W 50TH ST 742 W 51ST ST 836 W 53RD PL 633 E 63RD ST | Owned by City | - - - - - - - - - - - - - | RT-4 RS-3 RM-5 RS-3 C1-2 RS-3 RT-4 RM-5 RS-3 RS-3 RS-3 RS-3 RS-3 RS-3 RS-3 RS-3 | 20 NEW CITY 20 NEW CITY 20 WASHINGTON PARK 20 GREATER GRAND CROSSING 20 NEW CITY 20 ENGLEWOOD 20 NEW CITY 20 ENGLEWOOD 20 WASHINGTON PARK 20 NEW CITY | Unverified Unverified Unverified Unverified Unverified Unverified Unverified Partially Verified Partially Verified Partially Verified Unverified Unverified Unverified Unverified Unverified Partially Verified Partially Verified Partially Verified | | |
| 20-08-404-011-0000 20-08-315-022-0000 20-15-109-051-0000 20-22-105-046-0000 20-09-316-013-0000 20-09-113-037-0000 20-21-116-039-0000 20-09-112-005-0000 20-09-112-002-0000 20-09-112-002-0000 20-09-113-037-0000 20-08-123-031-0000 20-08-123-0000 20-08-123-10000 20-08-123-10000 20-08-123-10000 20-08-123-10000 | 933 W 51ST ST 5343 S BISHOP ST 5644 S INDIANA AVE 6638 S MICHIGAN AVE 5333 S HALSTED ST 330 W 58TH ST 722 W 51ST ST 6556 S UNION AVE 5724 S MICHIGAN AVE 728 W 54TH PL 5003 S HALSTED ST 1232 W 50TH ST 742 W 51ST ST 636 G SABO PL 633 E 63RD ST 5726 S WABASH AVE | Owned by City | | RT-4 RS-3 RM-5 RS-3 C1-2 RS-3 RS-3 RT-4 RM-5 RS-3 RS-3 RS-3 RS-3 RS-3 RS-3 RS-3 RT-4 | 20 NEW CITY 20 NEW CITY 20 WASHINGTON PARK 20 GREATER GRAND CROSSING 20 NEW CITY 20 ENGLEWOOD 20 NEW CITY 20 ENGLEWOOD 20 WASHINGTON PARK 20 NEW CITY 20 WOODLAWN 20 WASHINGTON PARK | Unverified Unverified Unverified Partially Verified Unverified Partially Verified Partially Verified Partially Verified Unverified Unverified Unverified Partially Verified Partially Verified Partially Verified Unverified Unverified Unverified Unverified Unverified Unverified Unverified | | |
| 20-08-404-011-0000 20-08-315-022-0000 20-13-109-051-0000 20-02-105-046-0000 20-09-316-013-0000 20-09-113-037-0000 20-21-116-039-0000 20-15-114-005-0000 20-09-112-002-0000 20-09-112-002-0000 20-08-123-031-0000 20-08-123-031-0000 20-08-420-025-0000 20-08-420-025-0000 20-08-422-039-0000 20-08-422-039-0000 | 933 W 51ST ST 5343 S BISHOP ST 5644 S INDIANA AVE 6638 S MICHIGAN AVE 5333 S HALSTED ST 330 W S8TH ST 722 W 51ST ST 6556 S UNION AVE 5724 S MICHIGAN AVE 728 W 54TH PL 5003 S HALSTED ST 1232 W 50TH ST 742 W 51ST ST 836 W 53RD PL 633 E 63RD ST 5726 S WABASH AVE 5342 S HALSTED ST | Owned by City | | RT-4 RS-3 RM-5 RS-3 C1-2 RS-3 RS-3 RT-4 RM-5 RS-3 B3-2 C1-2 RS-3 B3-3 C1-2 RS-3 B3-3 C1-2 RS-3 B3-3 C1-2 RS-3 B3-3 C1-2 RS-3 C1-2 RS-3 C1-2 RS-3 C1-2 RS-3 C1-2 RS-3 RS-3 RT-4 C1-2 | 20 NEW CITY 20 NEW CITY 20 WASHINGTON PARK 20 GREATER GRAND CROSSING 20 NEW CITY 20 ENGLEWOOD 20 NEW CITY 20 ENGLEWOOD 20 WASHINGTON PARK 20 NEW CITY 20 WASHINGTON PARK 20 NEW CITY | Unverified Unverified Unverified Partially Verified Partially Verified Partially Verified Partially Verified Partially Verified Unverified Unverified Unverified Unverified Partially Verified Partially Verified Partially Verified Partially Verified Unverified Unverified Unverified Unverified Unverified Unverified | | |
| 20-08-404-011-0000 20-08-315-022-0000 20-15-109-051-0000 20-22-105-046-0000 20-09-316-013-0000 20-09-313-013-0000 20-113-037-0000 20-113-037-0000 20-09-314-005-0000 20-09-314-005-0000 20-09-112-002-0000 20-09-113-029-0000 20-08-123-031-0000 20-08-123-0000 20-08-123-0000 20-08-123-0000 20-08-133-0000 20-08-313-0000 20-08-313-0000 20-08-313-0000 20-08-313-0000 20-08-313-0000 20-08-313-0000 | 933 W 51ST ST 5343 S BISHOP ST 5644 S INDIANA AVE 6638 S MICHIGAN AVE 6638 S MICHIGAN AVE 5333 S HALSTED ST 330 W 58TH ST 722 W 51ST ST 6556 S UNION AVE 5724 S MICHIGAN AVE 728 W 54TH PL 5003 S HALSTED ST 1232 W 50TH ST 742 W 51ST ST 836 W 53RD PL 633 E 63RD ST 5726 S WABASH AVE 5342 S HALSTED ST 5726 S WABASH AVE 5342 S HALSTED ST 5124 S LOOMIS BLVD 5709 S MICHIGAN AVE | Owned by City | | RT-4 RS-3 RM-5 RS-3 C1-2 RS-3 RT-4 RM-5 RS-3 RT-4 RM-5 RS-3 RT-4 RS-3 RS-3 RT-4 RT-4 RM-5 RS-3 RT-4 RM-5 RS-3 RT-4 RM-5 | 20 NEW CITY 20 NEW CITY 20 WASHINGTON PARK 20 GREATER GRAND CROSSING 20 NEW CITY 20 ENGLEWOOD 20 NEW CITY 20 ENGLEWOOD 20 WASHINGTON PARK 20 NEW CITY 20 WOODLAWN 20 WASHINGTON PARK 20 NEW CITY 20 WOODLAWN 20 WASHINGTON PARK 20 NEW CITY 20 NEW CITY | Unverified Unverified Unverified Partially Verified Partially Verified Partially Verified Partially Verified Partially Verified Unverified Unverified Unverified Partially Verified Partially Verified Partially Verified Unverified | | |
| 20-08-404-011-0000 20-08-315-022-0000 20-12-109-051-0000 20-22-105-046-0000 20-09-316-013-0000 20-09-316-013-0000 20-09-113-037-0000 20-113-037-0000 20-15-114-005-0000 20-09-324-029-0000 20-08-123-031-0000 20-09-112-0025-0000 20-08-212-031-0000 20-08-212-031-0000 20-15-113-027-0000 20-08-303-031-0000 20-08-303-031-0000 20-08-303-031-0000 20-15-115-002-0000 20-15-115-002-0000 | 933 W 51ST ST 5343 S BISHOP ST 5644 S INDIANA AVE 6638 S MICHIGAN AVE 6638 S MICHIGAN AVE 5333 S HALSTED ST 330 W 58TH ST 722 W 51ST ST 6556 S UNION AVE 5724 S MICHIGAN AVE 728 W 54TH PL 5003 S HALSTED ST 1232 W 50TH ST 742 W 51ST ST 836 W 53RD PL 633 E 63RD ST 5726 S WABASH AVE 5342 S HALSTED ST 5124 S LOOMIS BLVD 5709 S MICHIGAN AVE 5544 S HALSTED ST | Owned by City | | RT-4 RS-3 RM-5 RS-3 C1-2 RS-3 RS-3 RT-4 RM-5 RS-3 B3-2 RS-3 B3-2 RS-3 B3-2 RS-3 B3-3 C1-2 RS-3 B3-3 B3-3 B3-3 B3-3 B3-3 B3-3 B3-3 | 20 NEW CITY 20 NEW CITY 20 WASHINGTON PARK 20 GREATER GRAND CROSSING 20 NEW CITY 20 ENGLEWOOD 20 NEW CITY 20 ENGLEWOOD 20 WASHINGTON PARK 20 NEW CITY 20 WOODLAWN 20 WASHINGTON PARK 20 NEW CITY 20 NEW CITY 20 NEW CITY 20 NEW CITY 20 WOODLAWN 20 WASHINGTON PARK 20 NEW CITY 20 WASHINGTON PARK 20 ENGLEWOOD | Unverified Unverified Unverified Unverified Unverified Unverified Unverified Partially Verified Partially Verified Partially Verified Unverified Partially Verified Partially Verified | | |
| 20-08-404-011-0000 20-08-315-022-0000 20-15-109-051-0000 20-22-105-046-0000 20-09-316-013-0000 20-09-316-013-0000 20-09-113-037-0000 20-113-037-0000 20-09-114-005-0000 20-09-324-029-0000 20-09-112-002-0000 20-09-113-029-0000 20-08-123-031-0000 20-15-113-029-0000 20-15-113-027-0000 20-15-113-027-0000 20-15-115-002-0000 20-15-115-002-0000 20-15-115-002-0000 20-15-115-002-0000 20-15-115-002-0000 20-15-115-002-0000 20-15-115-002-0000 20-15-115-002-0000 20-15-115-002-0000 20-15-100000 20-15-100000 20-15-1000000 20-15-1000000 20-15-1000000 20-15-1000000 20-15-1000000000000000000000000000000000 | 933 W 51ST ST 5343 S BISHOP ST 5644 S INDIANA AVE 6638 S MICHIGAN AVE 6638 S MICHIGAN AVE 5333 S HALSTED ST 320 W 58TH ST 722 W 51ST ST 6556 S UNION AVE 5724 S MICHIGAN AVE 728 W 54TH PL 5003 S HALSTED ST 1232 W 50TH ST 742 W 51ST ST 836 W 53RD PL 633 E 63RD ST 5726 S WABASH AVE 5342 S HALSTED ST 5124 S LOOMIS BLVD 5709 S MICHIGAN AVE 5709 S MICHIGAN AVE 5445 S HALSTED ST 5716 S WABASH AVE 5709 S MICHIGAN AVE 5745 S MICHIGAN AVE 5745 S MICHIGAN AVE 5745 S MICHIGAN AVE 5741 S EVANS AVE | Owned by City | | RT-4 RS-3 RM-5 RS-3 C1-2 RS-3 RT-4 RM-5 RS-3 RT-4 RM-5 RS-3 B3-2 RS-3 B3-2 RS-3 RT-4 C1-2 RT-4 RM-5 RS-3 RT-4 C1-2 RT-4 RM-5 RS-3 RT-4 RM-5 RS-3 RT-4 RM-5 RS-3 RT-4 RM-5 RS-3 RS-3 RT-4 RM-5 RS-3 RS-3 RS-3 RS-3 RS-3 RS-3 | 20 NEW CITY 20 NEW CITY 20 WASHINGTON PARK 20 GREATER GRAND CROSSING 20 NEW CITY 20 ENGLEWOOD 20 NEW CITY 20 ENGLEWOOD 20 NEW CITY 20 ENGLEWOOD 20 WASHINGTON PARK 20 NEW CITY 20 WOODLAWN 20 WASHINGTON PARK 20 NEW CITY | Unverified Unverified Unverified Unverified Unverified Unverified Unverified Partially Verified Partially Verified Partially Verified Partially Verified Unverified Unverified Unverified Partially Verified Partially Verified Unverified Partially Verified Partially Verified | | |
| 20-08-404-011-0000 20-08-315-022-0000 20-15-109-051-0000 20-22-105-046-0000 20-09-316-013-0000 20-09-316-013-0000 20-113-037-0000 20-113-037-0000 20-09-314-005-0000 20-09-314-005-0000 20-09-112-002-0000 20-09-113-029-0000 20-08-123-031-0000 20-08-123-0000 20-08-123-0000 20-08-133-0000 20-15-113-027-0000 20-08-422-039-0000 20-08-422-039-0000 20-08-4303-031-0000 20-15-115-002-0000 20-17-207-021-0000 20-17-207-021-0000 20-18-402-020-0000 20-08-402-020-0000 | 933 W 51ST ST 5343 S BISHOP ST 5644 S INDIANA AVE 6638 S MICHIGAN AVE 6638 S MICHIGAN AVE 5333 S HALSTED ST 330 W 58TH ST 722 W 51ST ST 6556 S UNION AVE 5724 S MICHIGAN AVE 728 W 54TH PL 5003 S HALSTED ST 1232 W 50TH ST 742 W 51ST ST 836 W 53RD PL 633 E 63RD ST 5726 S WABASH AVE 5342 S HALSTED ST 5726 S WABASH AVE 5342 S HALSTED ST 5726 S WABASH AVE 5343 K SHALSTED ST 5776 S MICHIGAN AVE 5544 S HALSTED ST 5711 S EVANS AVE 5543 S HALSTED ST | Owned by City | | RT-4 RS-3 RS-3 RS-3 RS-3 RS-3 RS-3 RS-3 RS-3 | 20 NEW CITY 20 NEW CITY 20 WASHINGTON PARK 20 GREATER GRAND CROSSING 20 NEW CITY 20 ENGLEWOOD 20 NEW CITY 20 ENGLEWOOD 20 WASHINGTON PARK 20 NEW CITY 20 WOODLAWN 20 WASHINGTON PARK 20 NEW CITY 20 NEW CITY 20 WOODLAWN 20 NEW CITY 20 WASHINGTON PARK 20 ENGLEWOOD | Unverified Unverified Unverified Partially Verified Partially Verified Partially Verified Partially Verified Partially Verified Partially Verified Unverified Unverified Unverified Partially Verified Partially Verified Unverified Unverified Unverified Unverified Unverified Unverified Unverified Partially Verified Partially Verified Partially Verified Partially Verified | | |
| 20-08-404-011-0000 20-08-315-022-0000 20-12-109-051-0000 20-22-105-046-0000 20-09-316-013-0000 20-09-316-013-0000 20-09-113-037-0000 20-09-113-037-0000 20-09-112-002-0000 20-09-112-002-0000 20-08-123-031-0000 20-09-112-002-0000 20-08-20-0000 20-15-113-027-0000 20-15-113-027-0000 20-15-113-027-0000 20-15-113-027-0000 20-15-113-027-0000 20-15-115-0000 20-15-115-0000 20-15-115-0000 20-15-115-0000 20-17-270-021-0000 20-18-40-005-0000 20-08-402-020-0000 20-08-402-020-0000 | 933 W 51ST ST 5343 S BISHOP ST 5644 S INDIANA AVE 6638 S MICHIGAN AVE 6638 S MICHIGAN AVE 5330 W 58TH ST 722 W 51ST ST 722 W 51ST ST 6556 S UNION AVE 5724 S MICHIGAN AVE 728 W 54TH PL 5003 S HALSTED ST 1232 W 50TH ST 742 W 51ST ST 1232 W 50TH ST 742 W 51ST ST 836 W 53RD PL 633 E 63RD ST 5726 S WABASH AVE 5342 S HALSTED ST 5124 S LOOMIS BLVD 5709 S MICHIGAN AVE 5544 S HALSTED ST 6711 S EVANS AVE 5133 S ABERDEEN ST 817 W 54TH PL | Owned by City | | RT-4 RS-3 RM-5 RS-3 RS-3 RT-4 RM-5 RS-3 RT-4 RM-5 RS-3 B3-2 RS-3 C1-2 RS-3 B3-3 RT-4 RM-5 RS-3 B3-3 RT-4 RS-3 B3-3 RT-4 RS-3 RS-3 RS-3 RS-3 RS-3 RS-3 RS-3 RS-3 | 20 NEW CITY 20 NEW CITY 20 WASHINGTON PARK 20 GREATER GRAND CROSSING 20 NEW CITY 20 ENGLEWOOD 20 NEW CITY 20 ENGLEWOOD 20 WASHINGTON PARK 20 NEW CITY 20 WOODLAWN 20 WASHINGTON PARK 20 NEW CITY 20 WOODLAWN 20 WASHINGTON PARK 20 ENGLEWOOD 20 WOODLAWN 20 NEW CITY 20 NEW CITY 20 NEW CITY | Unverified Unverified Unverified Unverified Unverified Unverified Unverified Partially Verified Partially Verified Partially Verified Unverified | | |
| 20-08-404-011-0000 20-08-315-022-0000 20-15-109-051-0000 20-22-105-046-0000 20-09-316-013-0000 20-09-316-013-0000 20-113-037-0000 20-113-037-0000 20-09-314-005-0000 20-09-314-005-0000 20-09-112-002-0000 20-09-113-029-0000 20-08-123-031-0000 20-08-123-0000 20-08-123-0000 20-08-133-0000 20-15-113-027-0000 20-08-422-039-0000 20-08-422-039-0000 20-08-4303-031-0000 20-15-115-002-0000 20-17-207-021-0000 20-17-207-021-0000 20-18-402-020-0000 20-08-402-020-0000 | 933 W 51ST ST 5343 S BISHOP ST 5644 S INDIANA AVE 6638 S MICHIGAN AVE 6638 S MICHIGAN AVE 5333 S HALSTED ST 330 W 58TH ST 722 W 51ST ST 6556 S UNION AVE 5724 S MICHIGAN AVE 728 W 54TH PL 5003 S HALSTED ST 1232 W 50TH ST 742 W 51ST ST 836 W 53RD PL 633 E 63RD ST 5726 S WABASH AVE 5342 S HALSTED ST 5726 S WABASH AVE 5342 S HALSTED ST 5726 S WABASH AVE 5343 K SHALSTED ST 5776 S MICHIGAN AVE 5544 S HALSTED ST 5711 S EVANS AVE 5543 S HALSTED ST | Owned by City | | RT-4 RS-3 RS-3 RS-3 RS-3 RS-3 RS-3 RS-3 RS-3 | 20 NEW CITY 20 NEW CITY 20 WASHINGTON PARK 20 GREATER GRAND CROSSING 20 NEW CITY 20 ENGLEWOOD 20 NEW CITY 20 ENGLEWOOD 20 WASHINGTON PARK 20 NEW CITY 20 WOODLAWN 20 WASHINGTON PARK 20 NEW CITY 20 NEW CITY 20 WOODLAWN 20 NEW CITY 20 WASHINGTON PARK 20 ENGLEWOOD | Unverified Unverified Unverified Partially Verified Partially Verified Partially Verified Partially Verified Partially Verified Partially Verified Unverified Unverified Unverified Partially Verified Partially Verified Unverified Unverified Unverified Unverified Unverified Unverified Unverified Partially Verified Partially Verified Partially Verified Partially Verified | | |
| 20-08-404-011-0000 20-08-315-022-0000 20-12-109-051-0000 20-22-105-046-0000 20-09-316-013-0000 20-09-316-013-0000 20-09-113-037-0000 20-09-113-037-0000 20-09-112-002-0000 20-09-112-002-0000 20-08-123-031-0000 20-09-112-002-0000 20-08-20-0000 20-15-113-027-0000 20-15-113-027-0000 20-15-113-027-0000 20-15-113-027-0000 20-15-113-027-0000 20-15-115-0000 20-15-115-0000 20-15-115-0000 20-15-115-0000 20-17-270-021-0000 20-18-40-005-0000 20-08-402-020-0000 20-08-402-020-0000 | 933 W 51ST ST 5343 S BISHOP ST 5644 S INDIANA AVE 6638 S MICHIGAN AVE 6638 S MICHIGAN AVE 5330 W 58TH ST 722 W 51ST ST 722 W 51ST ST 6556 S UNION AVE 5724 S MICHIGAN AVE 728 W 54TH PL 5003 S HALSTED ST 1232 W 50TH ST 742 W 51ST ST 1232 W 50TH ST 742 W 51ST ST 836 W 53RD PL 633 E 63RD ST 5726 S WABASH AVE 5342 S HALSTED ST 5124 S LOOMIS BLVD 5709 S MICHIGAN AVE 5544 S HALSTED ST 6711 S EVANS AVE 5133 S ABERDEEN ST 817 W 54TH PL | Owned by City | | RT-4 RS-3 RM-5 RS-3 RS-3 RT-4 RM-5 RS-3 RT-4 RM-5 RS-3 B3-2 RS-3 C1-2 RS-3 B3-3 RT-4 RM-5 RS-3 B3-3 RT-4 RS-3 B3-3 RT-4 RS-3 RS-3 RS-3 RS-3 RS-3 RS-3 RS-3 RS-3 | 20 NEW CITY 20 NEW CITY 20 WASHINGTON PARK 20 GREATER GRAND CROSSING 20 NEW CITY 20 ENGLEWOOD 20 NEW CITY 20 ENGLEWOOD 20 WASHINGTON PARK 20 NEW CITY 20 WOODLAWN 20 WASHINGTON PARK 20 NEW CITY 20 WOODLAWN 20 WASHINGTON PARK 20 ENGLEWOOD 20 WOODLAWN 20 NEW CITY 20 NEW CITY 20 NEW CITY | Unverified Unverified Unverified Unverified Unverified Unverified Unverified Partially Verified Partially Verified Partially Verified Unverified | | |
| 20-08-404-011-0000 20-08-315-022-0000 20-15-109-051-0000 20-22-105-046-0000 20-09-316-013-0000 20-09-316-013-0000 20-09-113-037-0000 20-09-113-037-0000 20-09-112-002-0000 20-09-113-029-0000 20-09-113-029-0000 20-08-123-031-0000 20-15-113-027-0000 20-15-113-027-0000 20-15-113-027-0000 20-15-115-002-0000 20-15-115-002-0000 20-15-115-002-0000 20-15-115-002-0000 20-18-003-0000 20-18-003-0000 20-18-003-0000 20-18-003-0000 20-08-402-020-0000 20-08-402-020-0000 20-08-402-020-0000 20-08-430-031-0000 20-15-310-002-0000 | 933 W 51ST ST 5343 S BISHOP ST 5644 S INDIANA AVE 6638 S MICHIGAN AVE 6638 S MICHIGAN AVE 5333 S HALSTED ST 722 W 51ST ST 6556 S UNION AVE 5724 S MICHIGAN AVE 728 W 54TH PL 5003 S HALSTED ST 1232 W 50TH ST 742 W 51ST ST 836 W 53RD PL 633 E 63RD ST 5726 S WABASH AVE 5342 S HALSTED ST 5726 S WABASH AVE 5342 S HALSTED ST 57124 S LOOMIS BLVD 5709 S MICHIGAN AVE 5544 S HALSTED ST 6711 S EVANIS AVE 5133 S ABERDEEN ST 817 W 54TH PL 5911 S WABASH AVE 5911 S WABASH AVE | Owned by City | | RT-4 RS-3 RS-3 RS-3 RS-3 RS-3 RS-3 RS-3 RS-3 | 20 NEW CITY 20 NEW CITY 20 WASHINGTON PARK 20 GREATER GRAND CROSSING 20 NEW CITY 20 ENGLEWOOD 20 NEW CITY 20 ENGLEWOOD 20 WASHINGTON PARK 20 NEW CITY 20 WOODLAWN 20 WASHINGTON PARK 20 NEW CITY 20 WOODLAWN 20 WASHINGTON PARK 20 ENGLEWOOD 20 WOODLAWN 20 NEW CITY 20 NEW CITY 20 WASHINGTON PARK 20 ENGLEWOOD 20 NEW CITY 20 WASHINGTON PARK 20 ENGLEWOOD | Unverified Unverified Unverified Partially Verified Partially Verified Partially Verified Partially Verified Partially Verified Partially Verified Unverified Unverified Unverified Partially Verified Partially Verified Partially Verified Unverified Partially Verified Partially Verified Partially Verified Partially Verified Partially Verified Partially Verified | | |
| 20-08-404-011-0000 20-08-315-022-0000 20-19-19-051-0000 20-22-105-046-0000 20-09-316-013-0000 20-09-316-013-0000 20-09-113-037-0000 20-09-113-037-0000 20-09-112-002-0000 20-09-112-002-0000 20-09-112-002-0000 20-09-113-029-0000 20-09-113-029-0000 20-19-09-109-0000 20-19-0000 20-19-0000 20-19-0000 20-19-0000 20-19-00000 20-19-0000 20-19-0000 20-19-0000 20-19-0000 20-19-0000 20-19-0000 20-19-0000 20-19-0000 20-19-10000 20-19-10000 20-19-10000 20-19-10000 20-19-10000 20-19-10000 20-19-10000 20-19-10000 20-19-10000 20-19-10000 20-19-10000 20-19-10000 20-19-10000 | 933 W 51ST ST 5343 S BISHOP ST 5644 S INDIANA AVE 6638 S MICHIGAN AVE 5333 S HALSTED ST 330 W 58TH ST 722 W 51ST ST 6556 S UNION AVE 5724 S MICHIGAN AVE 728 W 54TH PL 5003 S HALSTED ST 1232 W 50TH ST 742 W 51ST ST 633 E 63RD ST 5726 S WABASH AVE 5342 S HALSTED ST 5124 S LOOMIS BLVD 5709 S MICHIGAN AVE 5709 S MICHIGAN AVE 5714 S WABASH AVE 5715 S WABASH AVE 5715 S WABASH AVE 5716 S WABASH AVE 5716 S WABASH AVE 5717 S MICHIGAN AVE 5718 S WABASH AVE | Owned by City | | RT-4 RS-3 RS-3 RT-4 RM-5 RS-3 RT-4 RM-5 RS-3 RT-4 RM-5 RS-3 B3-2 RS-3 C1-2 RT-4 RM-5 RS-3 B3-2 RT-4 RM-5 RS-3 RT-4 RM-5 RS-3 RT-4 RM-5 RS-3 RS-3 RS-3 RS-3 RS-3 RS-3 RS-3 RS-3 | 20 NEW CITY 20 NEW CITY 20 WASHINGTON PARK 20 GREATER GRAND CROSSING 20 NEW CITY 20 ENGLEWOOD 20 NEW CITY 20 ENGLEWOOD 20 WASHINGTON PARK 20 NEW CITY 20 WOODLAWN 20 WASHINGTON PARK 20 NEW CITY 20 WOODLAWN 20 NEW CITY | Unverified Unverified Unverified Unverified Unverified Unverified Partially Verified Partially Verified Partially Verified Unverified Partially Verified Partially Verified Unverified | | |
| 20-08-404-011-0000 20-08-315-022-0000 20-15-109-051-0000 20-22-105-046-0000 20-09-316-013-0000 20-09-316-013-0000 20-09-113-037-0000 20-09-113-037-0000 20-09-113-002-0000 20-09-113-029-0000 20-09-113-029-0000 20-08-123-031-0000 20-08-123-031-0000 20-15-113-027-0000 20-15-113-027-0000 20-15-115-022-0000 20-08-402-025-0000 20-08-402-025-0000 20-08-402-0000 20-15-115-002-0000 20-15-115-002-0000 20-16-219-025-0000 20-16-219-025-0000 20-16-219-025-0000 20-16-219-025-0000 20-16-219-025-0000 20-16-218-030-0000 | 933 W 51ST ST 5343 S BISHOP ST 5644 S INDIANA AVE 6638 S MICHIGAN AVE 6638 S MICHIGAN AVE 5333 S HALSTED ST 722 W 51ST ST 722 W 51ST ST 722 W 51ST ST 6556 S UNION AVE 5724 S MICHIGAN AVE 728 W 54TH PL 5003 S HALSTED ST 1232 W 50TH ST 742 W 51ST ST 836 W 53RD PL 633 E 63RD ST 5726 S WABASH AVE 5342 S HALSTED ST 5124 S LOOMIS BLVD 5709 S MICHIGAN AVE 5343 S ABERDEEN ST 6711 S EVANS AVE 5153 S ABERDEEN ST 817 W 54TH PL 5829 S LA SALLE ST 5424 S HALSTED ST 5791 S WABASH AVE 5829 S LA SALLE ST 5444 S HALSTED ST 5714 S LABLE ST 5445 S LA SALLE ST 5446 S HALSTED ST 5740 S LA SALLE ST | Owned by City | | RT-4 RS-3 RS-3 RS-3 RS-3 RS-3 RS-3 RS-3 RS-3 | 20 NEW CITY 20 NEW CITY 20 WASHINGTON PARK 20 GREATER GRAND CROSSING 20 NEW CITY 20 ENGLEWOOD 20 NEW CITY 20 ENGLEWOOD 20 WASHINGTON PARK 20 NEW CITY 20 WOODLAWN 20 WASHINGTON PARK 20 NEW CITY | Unverified Unverified Unverified Unverified Unverified Unverified Unverified Partially Verified Partially Verified Partially Verified Unverified Partially Verified Partially Verified Partially Verified Unverified Unverified Partially Verified Unverified Unverified Unverified Unverified Unverified Unverified Partially Verified | | |
| 20-08-404-011-0000 20-08-315-022-0000 20-15-109-051-0000 20-22-105-046-0000 20-09-316-013-0000 20-09-316-013-0000 20-113-037-0000 20-113-037-0000 20-113-037-0000 20-09-314-005-0000 20-09-314-005-0000 20-09-314-029-0000 20-09-113-029-0000 20-08-123-031-0000 20-08-133-031-0000 20-15-113-027-0000 20-08-422-039-0000 20-15-115-002-0000 20-15-115-002-0000 20-15-115-002-0000 20-15-115-002-0000 20-15-115-002-0000 20-15-115-002-0000 20-15-115-002-0000 20-15-115-002-0000 20-15-115-002-0000 20-16-219-015-0000 20-16-219-015-0000 20-16-219-015-0000 20-16-218-030-0000 20-16-218-030-0000 20-16-218-030-0000 | 933 W 51ST ST 5343 S BISHOP ST 5644 S INDIANA AVE 6638 S MICHIGAN AVE 6638 S MICHIGAN AVE 5333 S HALSTED ST 722 W 51ST ST 6556 S UNION AVE 5724 S MICHIGAN AVE 728 W 54TH PL 5003 S HALSTED ST 1232 W 50TH ST 742 W 51ST ST 836 W 53RD PL 633 E 63RD ST 5726 S WABASH AVE 5342 S HALSTED ST 5726 S WABASH AVE 5342 S HALSTED ST 57124 S LOOMIS BLVD 5709 S MICHIGAN AVE 5544 S HALSTED ST 6711 S EVANS AVE 5153 S ABERDEEN ST 817 W 54TH PL 5911 S WABASH AVE 5829 S LA SALLE ST 5424 S HALSTED ST 5742 S LA SALLE ST 5740 S LA SALLE ST | Owned by City | | RT-4 RS-3 RS-3 RS-3 RS-3 RS-3 RS-3 RS-3 RS-3 | 20 NEW CITY 20 NEW CITY 20 WASHINGTON PARK 20 GREATER GRAND CROSSING 20 NEW CITY 20 ENGLEWOOD 20 NEW CITY 20 ENGLEWOOD 20 WASHINGTON PARK 20 NEW CITY 20 WOODLAWN 20 WASHINGTON PARK 20 NEW CITY 20 WOODLAWN 20 WASHINGTON PARK 20 ENGLEWOOD 20 WOODLAWN 20 NEW CITY 20 WASHINGTON PARK 20 ENGLEWOOD 20 NEW CITY 20 WASHINGTON PARK 20 ENGLEWOOD 20 NEW CITY 20 WASHINGTON PARK 20 ENGLEWOOD 20 NEW CITY 20 NEW CITY 20 WASHINGTON PARK 20 ENGLEWOOD 20 NEW CITY | Unverified Unverified Unverified Partially Verified Partially Verified Partially Verified Partially Verified Partially Verified Partially Verified Unverified Unverified Unverified Partially Verified Partially Verified Partially Verified Unverified Unverified Unverified Unverified Unverified Unverified Unverified Unverified Partially Verified Partially Verified Partially Verified Unverified Unverified Unverified Unverified Unverified Unverified Unverified Partially Verified Unverified | | |
| 20-08-404-011-0000 20-08-315-022-0000 20-19-19-051-0000 20-22-105-046-0000 20-09-316-013-0000 20-09-316-013-0000 20-09-113-037-0000 20-09-113-037-0000 20-09-113-037-0000 20-09-324-029-0000 20-09-113-031-0000 20-09-113-029-0000 20-09-113-029-0000 20-19-13-029-0000 20-19-13-029-0000 20-19-13-029-0000 20-19-13-029-0000 20-19-13-029-0000 20-19-19-029-0000 20-19-09-0000 20-19-0000 20-19-0000 20-19-0000 20-19-0000 20-19-0000 20-19-0000 20-19-0000 20-19-0000 20-19-0000 20-19-0000 20-19-00000 20-19-00000 20-19-00000 20-19-00000 20-19-00000 20-19-00000 20-19-00000 20-19-00000000 20-19-0000000000000000000000000000000000 | 933 W 51ST ST 5343 S BISHOP ST 5644 S INDIANA AVE 6638 S MICHIGAN AVE 5333 S HALSTED ST 330 W 58TH ST 722 W 51ST ST 6556 S UNION AVE 5724 S MICHIGAN AVE 728 W 54TH PL 5003 S HALSTED ST 1232 W 50TH ST 742 W 51ST ST 1232 W 50TH ST 742 W 51ST ST 536 W 53RD PL 633 E 63RD ST 5726 S WABASH AVE 5342 S HALSTED ST 5124 S LOOMIS BLVD 5709 S MICHIGAN AVE 5749 S MICHIGAN AVE 5544 S HALSTED ST 6711 S EVANS AVE 5131 S WABASH AVE | Owned by City | | RT-4 RS-3 RS-3 RS-3 RT-4 RM-5 RS-3 RT-4 RM-5 RS-3 RS-3 C1-2 RS-3 RS-3 RT-4 RM-5 RS-3 RS-3 RT-4 RM-5 RS-3 RS-3 RT-4 RM-5 RS-3 RS-3 RS-3 RS-3 RS-3 RS-3 RS-3 RS-3 | 20 NEW CITY 20 NEW CITY 20 WASHINGTON PARK 20 GREATER GRAND CROSSING 20 NEW CITY 20 ENGLEWOOD 20 NEW CITY 20 ENGLEWOOD 20 WASHINGTON PARK 20 NEW CITY 20 ENGLEWOOD | Unverified Unverified Unverified Unverified Unverified Unverified Partially Verified Partially Verified Partially Verified Unverified Unverified Unverified Unverified Unverified Unverified Unverified Partially Verified Partially Verified Partially Verified Unverified Unverified Unverified Unverified Unverified Partially Verified Partially Verified Partially Verified Partially Verified Unverified Unverified Unverified Unverified Unverified Unverified Partially Verified Unverified Unverified Unverified Unverified Unverified | | |
| 20-08-404-011-0000 20-08-315-022-0000 20-15-109-051-0000 20-22-105-046-0000 20-09-316-013-0000 20-09-316-013-0000 20-09-113-037-0000 20-09-113-037-0000 20-09-113-002-0000 20-09-112-002-0000 20-09-112-002-0000 20-09-113-029-0000 20-08-123-031-0000 20-08-123-031-0000 20-15-113-027-0000 20-15-113-027-0000 20-15-115-002-0000 20-15-115-002-0000 20-15-115-002-0000 20-16-219-0000 20-16-219-0000 20-16-219-0000 20-16-219-0000 20-16-218-030-0000 20-16-218-030-0000 20-16-218-030-0000 20-08-427-023-0000 20-08-427-023-0000 20-08-428-048-0000 20-16-218-030-0000 20-16-218-030-0000 20-08-427-023-0000 20-08-427-023-0000 20-08-427-023-0000 20-08-427-023-0000 20-08-427-023-0000 20-08-427-023-0000 20-08-427-023-0000 20-08-427-023-0000 20-08-427-023-0000 20-08-427-023-0000 20-08-427-023-0000 20-08-427-023-0000 20-08-427-023-0000 | 933 W 51ST ST 5343 S BISHOP ST 5644 S INDIANA AVE 6638 S MICHIGAN AVE 6638 S MICHIGAN AVE 5333 S HALSTED ST 722 W 51ST ST 6556 S UNION AVE 5724 S MICHIGAN AVE 728 W 54TH PL 5003 S HALSTED ST 1232 W 50TH ST 742 W 51ST ST 836 W 53RD PL 633 E 63RD ST 5726 S WABASH AVE 5342 S HALSTED ST 5124 S LOOMIS BLVD 5709 S MICHIGAN AVE 5342 S HALSTED ST 5141 S EVANS AVE 5133 A BERDEEN ST 817 W 54TH PL 5911 S WABASH AVE 5829 S LA SALLE ST 5740 S LA SALLE ST 501 W 54TH ST 5740 S LA SALLE ST 501 W 54TH ST 815 W 53RD PL 5520 S EMERALD AVE | Owned by City | | RT-4 RS-3 RS-3 RS-3 RS-3 RS-3 RS-3 RS-3 RS-3 | 20 NEW CITY 20 NEW CITY 20 WASHINGTON PARK 20 GREATER GRAND CROSSING 20 NEW CITY 20 ENGLEWOOD 20 NEW CITY 20 ENGLEWOOD 20 WASHINGTON PARK 20 NEW CITY 20 WOODLAWN 20 WASHINGTON PARK 20 NEW CITY | Unverified Unverified Unverified Unverified Unverified Unverified Partially Verified Partially Verified Partially Verified Partially Verified Unverified Unverified Unverified Partially Verified Partially Verified Partially Verified Unverified Unverified Unverified Unverified Unverified Unverified Unverified Unverified Partially Verified Partially Verified Partially Verified Unverified Unverified Unverified Unverified Unverified Unverified Unverified Unverified Partially Verified Unverified Partially Verified Unverified Partially Verified Unverified Unverified Partially Verified Unverified Partially Verified Unverified Partially Verified | | |
| 20-08-404-011-0000 20-08-315-022-0000 20-19-19-051-0000 20-22-105-046-0000 20-09-316-013-0000 20-09-316-013-0000 20-09-113-037-0000 20-09-113-037-0000 20-09-113-037-0000 20-09-324-029-0000 20-09-113-031-0000 20-09-113-029-0000 20-09-113-029-0000 20-19-13-029-0000 20-19-13-029-0000 20-19-13-029-0000 20-19-13-029-0000 20-19-13-029-0000 20-19-19-029-0000 20-19-09-0000 20-19-0000 20-19-0000 20-19-0000 20-19-0000 20-19-0000 20-19-0000 20-19-0000 20-19-0000 20-19-0000 20-19-0000 20-19-00000 20-19-00000 20-19-00000 20-19-00000 20-19-00000 20-19-00000 20-19-00000 20-19-00000000 20-19-0000000000000000000000000000000000 | 933 W 51ST ST 5343 S BISHOP ST 5644 S INDIANA AVE 6638 S MICHIGAN AVE 5333 S HALSTED ST 330 W 58TH ST 722 W 51ST ST 6556 S UNION AVE 5724 S MICHIGAN AVE 728 W 54TH PL 5003 S HALSTED ST 1232 W 50TH ST 742 W 51ST ST 1232 W 50TH ST 742 W 51ST ST 536 W 53RD PL 633 E 63RD ST 5726 S WABASH AVE 5342 S HALSTED ST 5124 S LOOMIS BLVD 5709 S MICHIGAN AVE 5749 S MICHIGAN AVE 5544 S HALSTED ST 6711 S EVANS AVE 5131 S WABASH AVE | Owned by City | | RT-4 RS-3 RS-3 RS-3 RT-4 RM-5 RS-3 RT-4 RM-5 RS-3 RS-3 C1-2 RS-3 RS-3 RT-4 RM-5 RS-3 RS-3 RT-4 RM-5 RS-3 RS-3 RT-4 RM-5 RS-3 RS-3 RS-3 RS-3 RS-3 RS-3 RS-3 RS-3 | 20 NEW CITY 20 NEW CITY 20 WASHINGTON PARK 20 GREATER GRAND CROSSING 20 NEW CITY 20 ENGLEWOOD 20 NEW CITY 20 ENGLEWOOD 20 WASHINGTON PARK 20 NEW CITY 20 ENGLEWOOD | Unverified Unverified Unverified Unverified Unverified Unverified Partially Verified Partially Verified Partially Verified Unverified Unverified Unverified Unverified Unverified Unverified Unverified Partially Verified Partially Verified Partially Verified Unverified Unverified Unverified Unverified Unverified Partially Verified Partially Verified Partially Verified Partially Verified Unverified Unverified Unverified Unverified Unverified Unverified Partially Verified Unverified Unverified Unverified Unverified Unverified | | |
| 20-08-404-011-0000 20-08-315-022-0000 20-15-109-051-0000 20-22-105-046-0000 20-09-316-013-0000 20-09-316-013-0000 20-09-113-037-0000 20-09-113-037-0000 20-09-113-002-0000 20-09-112-002-0000 20-09-112-002-0000 20-09-113-029-0000 20-08-123-031-0000 20-08-123-031-0000 20-15-113-027-0000 20-15-113-027-0000 20-15-115-002-0000 20-15-115-002-0000 20-15-115-002-0000 20-16-219-0000 20-16-219-0000 20-16-219-0000 20-16-219-0000 20-16-218-030-0000 20-16-218-030-0000 20-16-218-030-0000 20-08-427-023-0000 20-08-427-023-0000 20-08-428-048-0000 20-16-218-030-0000 20-16-218-030-0000 20-08-427-023-0000 20-08-427-023-0000 20-08-427-023-0000 20-08-427-023-0000 20-08-427-023-0000 20-08-427-023-0000 20-08-427-023-0000 20-08-427-023-0000 20-08-427-023-0000 20-08-427-023-0000 20-08-427-023-0000 20-08-427-023-0000 20-08-427-023-0000 | 933 W 51ST ST 5343 S BISHOP ST 5644 S INDIANA AVE 6638 S MICHIGAN AVE 6638 S MICHIGAN AVE 5333 S HALSTED ST 722 W 51ST ST 6556 S UNION AVE 5724 S MICHIGAN AVE 728 W 54TH PL 5003 S HALSTED ST 1232 W 50TH ST 742 W 51ST ST 836 W 53RD PL 633 E 63RD ST 5726 S WABASH AVE 5342 S HALSTED ST 5124 S LOOMIS BLVD 5709 S MICHIGAN AVE 5342 S HALSTED ST 5141 S EVANS AVE 5133 A BERDEEN ST 817 W 54TH PL 5911 S WABASH AVE 5829 S LA SALLE ST 5740 S LA SALLE ST 501 W 54TH ST 5740 S LA SALLE ST 501 W 54TH ST 815 W 53RD PL 5520 S EMERALD AVE | Owned by City | | RT-4 RS-3 RS-3 RS-3 RS-3 RS-3 RS-3 RS-3 RS-3 | 20 NEW CITY 20 NEW CITY 20 WASHINGTON PARK 20 GREATER GRAND CROSSING 20 NEW CITY 20 ENGLEWOOD 20 NEW CITY 20 ENGLEWOOD 20 WASHINGTON PARK 20 NEW CITY 20 WOODLAWN 20 WASHINGTON PARK 20 NEW CITY | Unverified Unverified Unverified Unverified Unverified Unverified Partially Verified Partially Verified Partially Verified Partially Verified Unverified Unverified Unverified Partially Verified Partially Verified Partially Verified Unverified Unverified Unverified Unverified Unverified Unverified Unverified Unverified Partially Verified Partially Verified Partially Verified Unverified Unverified Unverified Unverified Unverified Unverified Unverified Unverified Partially Verified Unverified Partially Verified Unverified Partially Verified Unverified Unverified Partially Verified Unverified Partially Verified Unverified Partially Verified Partially Verified | | |
| 20-08-404-011-0000 20-08-315-022-0000 20-19-19-051-0000 20-22-105-046-0000 20-09-316-013-0000 20-09-316-013-0000 20-09-113-037-0000 20-09-113-037-0000 20-09-113-037-0000 20-09-324-029-0000 20-09-312-002-0000 20-09-113-029-0000 20-09-113-029-0000 20-19-103-029-0000 20-19-103-029-0000 20-19-103-029-0000 20-19-103-029-0000 20-19-103-029-0000 20-19-103-029-0000 20-19-103-029-0000 20-19-103-029-0000 20-19-103-029-0000 20-19-103-029-0000 20-19-103-029-0000 20-19-207-021-0000 20-19-207-021-0000 20-18-301-002-0000 20-18-301-002-0000 20-18-301-002-0000 20-18-301-002-0000 20-18-219-025-0000 20-18-219-025-0000 20-18-219-025-0000 20-18-219-025-0000 20-18-219-025-0000 20-18-219-025-0000 20-18-219-025-0000 20-18-219-025-0000 20-18-219-025-0000 20-18-319-03-0000 20-18-319-03-0000 20-18-319-03-0000 20-08-314-033-0000 20-08-314-033-0000 | 933 W 51ST ST 5343 S BISHOP ST 5644 S INDIANA AVE 6638 S MICHIGAN AVE 6638 S MICHIGAN AVE 5333 S HALSTED ST 722 W 51ST ST 6556 S UNION AVE 5724 S MICHIGAN AVE 728 W 54TH PL 5003 S HALSTED ST 1232 W 50TH ST 742 W 51ST ST 6736 S W 35RD PL 633 E 63RD ST 5726 S WABASH AVE 5342 S HALSTED ST 5124 S LOOMIS BLVD 5709 S MICHIGAN AVE 5709 S MICHIGAN AVE 5153 S ABERDEEN ST 817 W 54TH PL 5911 S WABASH AVE 5829 S LA SALLE ST 901 W 54TH ST 181 S WABASH AVE 5829 S LA SALLE ST 901 W 54TH ST 181 S WABASH AVE 5829 S LA SALLE ST 901 W 54TH ST 181 S W 53RD PL 5520 S EMERALD AVE 5316 S BISHOP ST 5005 S ABERDEEN ST | Owned by City | | RT-4 RS-3 RS-3 RS-3 RS-3 RS-3 RS-3 RS-3 RS-3 | 20 NEW CITY 20 NEW CITY 20 WASHINGTON PARK 20 GREATER GRAND CROSSING 20 NEW CITY 20 ENGLEWOOD 20 NEW CITY 20 ENGLEWOOD 20 NEW CITY 20 WASHINGTON PARK 20 ENGLEWOOD 20 WOODLAWN 20 NEW CITY 20 ENGLEWOOD 20 NEW CITY 20 ENGLEWOOD 20 NEW CITY 20 NEW CITY 20 ENGLEWOOD 20 NEW CITY | Unverified Unverified Unverified Unverified Unverified Unverified Partially Verified Partially Verified Partially Verified Unverified Unverified Unverified Unverified Unverified Unverified Unverified Partially Verified Partially Verified Partially Verified Unverified Unverified Unverified Unverified Unverified Partially Verified Partially Verified Partially Verified Partially Verified Unverified Unverified Unverified Unverified Unverified Unverified Unverified Partially Verified Unverified Partially Verified Unverified Unverified Partially Verified Partially Verified Partially Verified Partially Verified | | |
| 20-08-404-011-0000 20-08-315-022-0000 20-15-109-051-0000 20-22-105-046-0000 20-09-316-013-0000 20-09-316-013-0000 20-09-113-037-0000 20-09-113-037-0000 20-09-113-002-0000 20-09-324-029-0000 20-09-112-002-0000 20-09-113-029-0000 20-09-113-029-0000 20-08-123-031-0000 20-15-113-022-0000 20-15-113-027-0000 20-15-115-022-0000 20-15-115-002-0000 20-15-115-002-0000 20-16-219-025-0000 20-08-402-025-0000 20-08-402-025-0000 20-08-402-025-0000 20-16-218-030-0000 20-16-219-025-0000 20-08-422-023-0000 20-08-422-023-0000 20-08-422-023-0000 20-08-422-023-0000 20-08-423-031-0000 20-08-423-031-0000 20-08-423-031-0000 20-08-423-031-0000 20-08-423-031-0000 20-08-423-031-0000 20-08-423-031-0000 20-08-423-031-0000 | 933 W 51ST ST 5343 S BISHOP ST 5644 S INDIANA AVE 6638 S MICHIGAN AVE 6638 S MICHIGAN AVE 5333 S HALSTED ST 722 W 51ST ST 722 W 51ST ST 722 W 51ST ST 6556 S UNION AVE 5724 S MICHIGAN AVE 728 W 54TH PL 5003 S HALSTED ST 1232 W 50TH ST 742 W 51ST ST 836 W 53RD PL 6338 E 63RD ST 5726 S WABASH AVE 5342 S HALSTED ST 5124 S LOOMIS BLVD 5709 S MICHIGAN AVE 5342 S HALSTED ST 5141 S EVANS AVE 5153 S ABERDEEN ST 817 W 54TH PL 5829 S LA SALLE ST 501 W 54TH ST 818 W 54TH ST 819 S LA SALLE ST 501 W 54TH ST 815 W 53RD PL 5520 S EMERALD AVE 5316 S BISHOP ST 500S S ABERDEEN ST 815 W 53RD PL 5520 S EMERALD AVE 5316 S BISHOP ST 500S S ABERDEEN ST 5145 S LAFLIN ST | Owned by City | | RT-4 RS-3 RS-3 RS-3 RS-3 RS-3 RS-3 RS-3 RS-3 | 20 NEW CITY 20 NEW CITY 20 NASHINGTON PARK 20 GREATER GRAND CROSSING 20 NEW CITY 20 ENGLEWOOD 20 NEW CITY 20 ENGLEWOOD 20 NEW CITY 20 WASHINGTON PARK 20 NEW CITY 20 WASHINGTON PARK 20 ENGLEWOOD 20 WOODLAWN 20 NEW CITY | Unverified Unverified Unverified Vnverified Vnverified Vnverified Vnverified Partially Verified Partially Verified Partially Verified Partially Verified Unverified Unverified Unverified Vnverified Vnverified Unverified Unverified Unverified Unverified Unverified Unverified Unverified Vnverified Vnverified Vnverified Vnverified Vnverified Vnverified Vnverified Unverified Unverified Unverified Partially Verified Vnverified Partially Verified Unverified Partially Verified Unverified Unverified Vnverified | | |
| 20-08-404-011-0000 20-08-315-022-0000 20-10-15-109-051-0000 20-10-15-109-051-0000 20-09-316-013-0000 20-09-316-013-0000 20-09-113-037-0000 20-113-039-0000 20-15-114-003-0000 20-09-324-029-0000 20-08-123-031-0000 20-09-113-029-0000 20-08-123-031-0000 20-08-123-031-0000 20-15-113-027-0000 20-15-113-027-0000 20-15-113-027-0000 20-15-113-027-0000 20-15-113-0000 20-15-113-0000 20-15-113-0000 20-15-113-0000 20-15-113-0000 20-15-113-0000 20-15-113-0000 20-15-113-0000 20-15-113-0000 20-15-113-0000 20-15-113-000000 20-16-218-030-0000 20-08-428-048-0000 20-16-218-030-0000 20-08-422-023-0000 20-08-422-023-0000 20-08-421-033-0000 20-08-216-003-0000 20-08-216-003-0000 20-08-216-003-0000 20-08-216-003-0000 20-08-216-003-0000 20-08-216-003-0000 20-08-216-003-0000 20-08-216-003-0000 | 933 W 51ST ST 5343 S BISHOP ST 5644 S INDIANA AVE 6638 S MICHIGAN AVE 6638 S MICHIGAN AVE 5330 W 58TH ST 722 W 51ST ST 722 W 51ST ST 6556 S UNION AVE 5724 S MICHIGAN AVE 728 W 54TH PL 5003 S HALSTED ST 1232 W 50TH ST 742 W 51ST ST 1232 W 50TH ST 742 W 51ST ST 836 W 53RD PL 633 E 63RD ST 5726 S WABASH AVE 5342 S HALSTED ST 5124 S LOOMIS BLVD 5709 S MICHIGAN AVE 5544 S HALSTED ST 6711 S EVANS AVE 5544 S HALSTED ST 8137 W 54TH PL 5911 S WABASH AVE 5913 A SAREDEEN ST 817 W 54TH PL 5911 S WABASH AVE 5424 S HALSTED ST 5740 S LA SALLE ST 5424 S HALSTED ST 5740 S LA SALLE ST 901 W 54TH ST 815 W 53RD PL 5520 S EMERALD AVE 5316 S BISHOP ST 5005 S ABERDEEN ST 5145 S LAFLIN ST 5330 S EMERALD AVE | Owned by City | | RT-4 RS-3 RS-3 RS-3 RS-3 RS-3 RS-3 RS-3 RS-3 | 20 NEW CITY 20 NEW CITY 20 WASHINGTON PARK 20 GREATER GRAND CROSSING 20 NEW CITY 20 ENGLEWOOD 20 NEW CITY 20 ENGLEWOOD 20 WASHINGTON PARK 20 NEW CITY | Unverified Unverified Unverified Unverified Unverified Unverified Unverified Partially Verified Partially Verified Partially Verified Unverified Unverified Unverified Unverified Unverified Partially Verified Partially Verified Partially Verified Partially Verified Unverified | | |
| 20-08-404-011-0000 20-08-315-022-0000 20-15-109-051-0000 20-22-105-046-0000 20-09-316-013-0000 20-09-316-013-0000 20-09-113-037-0000 20-09-113-037-0000 20-09-324-029-0000 20-09-324-029-0000 20-09-112-002-0000 20-09-113-029-0000 20-09-113-029-0000 20-15-113-029-0000 20-15-113-027-0000 20-15-113-027-0000 20-15-113-027-0000 20-15-113-027-0000 20-15-113-027-0000 20-15-301-0000 20-15-301-0000 20-15-301-0000 20-16-218-030-0000 20-16-218-030-0000 20-16-218-030-0000 20-16-218-030-0000 20-16-218-030-0000 20-16-218-030-0000 20-16-218-030-0000 20-08-427-023-0000 20-08-427-023-0000 20-08-314-033-0000 20-08-314-033-0000 20-08-316-033-0000 20-08-316-033-0000 20-08-316-033-0000 20-08-316-033-0000 20-08-316-033-0000 20-08-316-033-0000 20-08-316-033-0000 20-08-316-033-0000 | 933 W 51ST ST 5343 S BISHOP ST 5644 S INDIANA AVE 6638 S MICHIGAN AVE 5333 S HALSTED ST 330 W 58TH ST 722 W 51ST ST 6556 S UNION AVE 5724 S MICHIGAN AVE 728 W 54TH PL 5003 S HALSTED ST 1232 W 50TH ST 742 W 51ST ST 6736 S W 35RD PL 633 E 63RD ST 5726 S WABASH AVE 5342 S HALSTED ST 5124 S LOOMIS BLVD 5709 S MICHIGAN AVE 5709 S MICHIGAN AVE 5153 S ABERDEEN ST 817 W 54TH PL 5911 S WABASH AVE 5829 S LA SALLE ST 901 W 54TH ST 5740 S LA SALLE ST 901 W 54TH ST 815 W 53RD PL 5520 S EMERALD AVE 5316 S BISHOP ST 500 S ABERDEEN ST 815 W 53RD PL 5520 S EMERALD AVE 5316 S BISHOP ST 500 S ABERDEEN ST 5145 S LAFLIN ST 5330 S EMERALD AVE 5330 S EMERALD AVE 5330 S ABERDEEN ST | Owned by City | | RT-4 RS-3 RS-3 RS-3 RS-3 RS-3 RS-3 RS-3 RS-3 | 20 NEW CITY 20 NEW CITY 20 WASHINGTON PARK 20 GREATER GRAND CROSSING 20 NEW CITY 20 ENGLEWOOD 20 NEW CITY 20 ENGLEWOOD 20 NEW CITY 20 WOODLAWN 20 WASHINGTON PARK 20 NEW CITY 20 NEW CITY 20 NEW CITY 20 NEW CITY 20 WASHINGTON PARK 20 ENGLEWOOD 20 WOODLAWN 20 NEW CITY 20 WASHINGTON PARK 20 ENGLEWOOD 20 WOODLAWN 20 NEW CITY 20 NEW CITY 20 NEW CITY 20 NEW CITY 20 ENGLEWOOD 20 NEW CITY | Unverified Unverified Unverified Unverified Unverified Unverified Partially Verified Partially Verified Partially Verified Partially Verified Unverified Partially Verified Partially Verified Partially Verified Partially Verified Unverified | | |
| 20-08-404-011-0000 20-08-315-022-0000 20-15-109-051-0000 20-22-105-046-0000 20-09-316-013-0000 20-09-316-013-0000 20-09-113-037-0000 20-09-113-037-0000 20-09-113-002-0000 20-09-113-002-0000 20-09-113-022-0000 20-09-113-022-0000 20-08-123-031-0000 20-08-123-031-0000 20-15-113-022-0000 20-15-113-022-0000 20-15-113-022-0000 20-15-115-002-0000 20-15-115-002-0000 20-15-115-002-0000 20-16-219-025-0000 20-08-402-025-0000 20-08-402-025-0000 20-08-402-025-0000 20-08-402-025-0000 20-08-402-025-0000 20-08-410-031-0000 20-16-219-025-0000 20-08-428-048-0000 20-08-428-048-0000 20-08-428-048-0000 20-08-428-023-0000 20-08-314-033-00000 20-08-316-033-00000 20-08-317-003-00000 20-08-317-003-00000 20-08-417-003-00000 20-08-417-003-00000 20-08-417-003-00000 20-08-417-003-00000 20-08-417-003-00000 20-08-417-003-00000 | 933 W 51ST ST 5343 S BISHOP ST 5644 S INDIANA AVE 6638 S MICHIGAN AVE 6638 S MICHIGAN AVE 5333 S HALSTED ST 722 W 51ST ST 722 W 51ST ST 722 W 51ST ST 725 S UNION AVE 5724 S MICHIGAN AVE 728 W 54TH PL 5003 S HALSTED ST 1232 W 50TH ST 742 W 51ST ST 836 W 53RD PL 633 E 63RD ST 5726 S WABASH AVE 5342 S HALSTED ST 5124 S LOOMIS BLVD 5709 S MICHIGAN AVE 5342 S HALSTED ST 5141 S EVANS AVE 5153 S ABERDEEN ST 817 W 54TH PL 5829 S LA SALLE ST 501 W 54TH ST 818 W 53RD PL 5829 S LA SALLE ST 501 S SALLE ST 514 S LA SALLE ST 515 S SALLE ST 514 S LA SALLE ST 515 S SALLE ST 515 S SALLE ST 514 S LA SALLE ST 515 S SALLE ST | Owned by City | | RT-4 RS-3 RS-3 RS-3 RS-3 RS-3 RS-3 RS-3 RS-3 | 20 NEW CITY 20 NEW CITY 20 WASHINGTON PARK 20 GREATER GRAND CROSSING 20 NEW CITY 20 ENGLEWOOD 20 NEW CITY 20 ENGLEWOOD 20 WASHINGTON PARK 20 NEW CITY 20 WOODLAWN 20 WASHINGTON PARK 20 NEW CITY 20 WOODLAWN 20 WASHINGTON PARK 20 ENGLEWOOD 20 WOODLAWN 20 NEW CITY | Unverified Unverified Unverified Unverified Unverified Partially Verified Partially Verified Partially Verified Partially Verified Unverified Partially Verified Partially Verified Partially Verified Unverified | | |
| 20-08-404-011-0000 20-08-315-022-0000 20-19-19-051-0000 20-19-19-051-0000 20-19-19-061-0000 20-09-316-013-0000 20-09-316-013-0000 20-09-113-037-0000 20-19-114-003-0000 20-09-113-003-0000 20-09-113-002-0000 20-09-113-002-0000 20-09-113-029-0000 20-08-123-031-0000 20-09-113-029-0000 20-113-029-0000 20-113-029-0000 20-113-029-0000 20-18-113-027-0000 20-18-113-027-0000 20-18-113-027-0000 20-18-113-027-0000 20-18-113-027-0000 20-18-113-027-0000 20-18-113-027-0000 20-18-303-031-0000 20-18-303-031-0000 20-18-303-031-0000 20-18-301-002-0000 20-18-301-002-0000 20-18-301-002-0000 20-18-218-038-0000 20-18-218-038-0000 20-18-218-038-0000 20-08-418-038-0000 20-08-316-033-0000 20-08-316-033-0000 20-08-316-033-0000 20-08-316-033-0000 20-08-316-033-0000 20-08-316-033-0000 20-08-417-003-0000 20-08-417-003-0000 20-08-405-006-0000 20-16-100-040-0000 | 933 W 51ST ST 5343 S BISHOP ST 5644 S INDIANA AVE 6638 S MICHIGAN AVE 5333 S HALSTED ST 330 W 58TH ST 722 W 51ST ST 6556 S UNION AVE 5724 S MICHIGAN AVE 5724 S MICHIGAN AVE 728 W 54TH PL 5003 S HALSTED ST 1232 W 50TH ST 742 W 51ST ST 836 W 53RD PL 633 E 63RD ST 5726 S WABASH AVE 5342 S HALSTED ST 5124 S LOOMIS BLVD 5709 S MICHIGAN AVE 5544 S HALSTED ST 6711 S EVANS AVE 5544 S HALSTED ST 6711 S EVANS AVE 5544 S HALSTED ST 5740 S LA SALLE ST 512 S SABERDEEN ST 815 W 53RD PL 5520 S EMERALD AVE 5305 S ABERDEEN ST 5145 S LAFLIN ST 5305 S EMERALD AVE 5305 S ABERDEEN ST 5145 S LAFLIN ST 5303 S EMERALD AVE 5305 S ABERDEEN ST 5145 S LAFLIN ST 5303 S EMERALD AVE 5305 S ABERDEEN ST 5145 S LAFLIN ST 5303 S EMERALD AVE 5305 S ABERDEEN ST 5145 S LAFLIN ST 5305 S EMERALD AVE 5305 S ABERDEEN ST 5145 S LAFLIN ST 5305 S EMERALD AVE 5305 S ABERDEEN ST 5145 S LAFLIN ST 5305 S EMERALD AVE 5305 S ABERDEEN ST 5145 S LAFLIN ST 5305 S EMERALD AVE 5305 S ABERDEEN ST 5145 S LAFLIN ST 5305 S EMERALD AVE 5305 S ABERDEEN ST 5145 S LAFLIN ST 5305 S EMERALD AVE 5305 S ABERDEEN ST 5424 S W 515T ST 5922 S LAFAYETTE AVE | Owned by City | | RT-4 RS-3 RS-3 RS-3 RT-4 RM-5 RS-3 RS-3 RT-4 RM-5 RS-3 B3-2 RS-3 B3-3 RT-4 RM-5 RS-3 B3-2 RS-3 RS-3 RS-3 RS-3 RS-3 RS-3 RS-3 RS-3 | 20 NEW CITY 20 NEW CITY 20 WASHINGTON PARK 20 GREATER GRAND CROSSING 20 NEW CITY 20 ENGLEWOOD 20 NEW CITY 20 ENGLEWOOD 20 WASHINGTON PARK 20 NEW CITY | Unverified Unverified Unverified Unverified Unverified Unverified Unverified Partially Verified Partially Verified Partially Verified Unverified Unverified Unverified Unverified Unverified Unverified Partially Verified Partially Verified Partially Verified Unverified Unverified Unverified Unverified Unverified Partially Verified Partially Verified Partially Verified Partially Verified Unverified | | |
| 20-08-404-011-0000 20-08-315-022-0000 20-15-109-051-0000 20-22-105-046-0000 20-09-316-013-0000 20-09-316-013-0000 20-09-113-037-0000 20-09-113-037-0000 20-09-113-002-0000 20-09-113-002-0000 20-09-113-022-0000 20-09-113-022-0000 20-08-123-031-0000 20-08-123-031-0000 20-15-113-022-0000 20-15-113-022-0000 20-15-113-022-0000 20-15-115-002-0000 20-15-115-002-0000 20-15-115-002-0000 20-16-219-025-0000 20-08-402-025-0000 20-08-402-025-0000 20-08-402-025-0000 20-08-402-025-0000 20-08-402-025-0000 20-08-410-031-0000 20-16-219-025-0000 20-08-428-048-0000 20-08-428-048-0000 20-08-428-048-0000 20-08-428-023-0000 20-08-314-033-00000 20-08-316-033-00000 20-08-317-003-00000 20-08-317-003-00000 20-08-417-003-00000 20-08-417-003-00000 20-08-417-003-00000 20-08-417-003-00000 20-08-417-003-00000 20-08-417-003-00000 | 933 W 51ST ST 5343 S BISHOP ST 5644 S INDIANA AVE 6638 S MICHIGAN AVE 6638 S MICHIGAN AVE 5333 S HALSTED ST 722 W 51ST ST 722 W 51ST ST 722 W 51ST ST 725 S UNION AVE 5724 S MICHIGAN AVE 728 W 54TH PL 5003 S HALSTED ST 1232 W 50TH ST 742 W 51ST ST 836 W 53RD PL 633 E 63RD ST 5726 S WABASH AVE 5342 S HALSTED ST 5124 S LOOMIS BLVD 5709 S MICHIGAN AVE 5342 S HALSTED ST 5141 S EVANS AVE 5153 S ABERDEEN ST 817 W 54TH PL 5829 S LA SALLE ST 501 W 54TH ST 818 W 53RD PL 5829 S LA SALLE ST 501 S SALLE ST 514 S LA SALLE ST 515 S SALLE ST 514 S LA SALLE ST 515 S SALLE ST 515 S SALLE ST 514 S LA SALLE ST 515 S SALLE ST | Owned by City | | RT-4 RS-3 RS-3 RS-3 RS-3 RS-3 RS-3 RS-3 RS-3 | 20 NEW CITY 20 NEW CITY 20 WASHINGTON PARK 20 GREATER GRAND CROSSING 20 NEW CITY 20 ENGLEWOOD 20 NEW CITY 20 ENGLEWOOD 20 WASHINGTON PARK 20 NEW CITY 20 WOODLAWN 20 WASHINGTON PARK 20 NEW CITY 20 WOODLAWN 20 WASHINGTON PARK 20 ENGLEWOOD 20 WOODLAWN 20 NEW CITY | Unverified Unverified Unverified Unverified Unverified Partially Verified Partially Verified Partially Verified Partially Verified Unverified Partially Verified Partially Verified Partially Verified Unverified | | |
| 20-08-404-011-0000 20-08-315-022-0000 20-19-19-051-0000 20-19-19-051-0000 20-19-19-061-0000 20-09-316-013-0000 20-09-316-013-0000 20-09-113-037-0000 20-19-114-003-0000 20-09-113-003-0000 20-09-113-002-0000 20-09-113-002-0000 20-09-113-029-0000 20-08-123-031-0000 20-09-113-029-0000 20-113-029-0000 20-113-029-0000 20-113-029-0000 20-18-113-027-0000 20-18-113-027-0000 20-18-113-027-0000 20-18-113-027-0000 20-18-113-027-0000 20-18-113-027-0000 20-18-113-027-0000 20-18-303-031-0000 20-18-303-031-0000 20-18-303-031-0000 20-18-301-002-0000 20-18-301-002-0000 20-18-301-002-0000 20-18-218-038-0000 20-18-218-038-0000 20-18-218-038-0000 20-08-418-038-0000 20-08-316-033-0000 20-08-316-033-0000 20-08-316-033-0000 20-08-316-033-0000 20-08-316-033-0000 20-08-316-033-0000 20-08-417-003-0000 20-08-417-003-0000 20-08-405-006-0000 20-16-100-040-0000 | 933 W 51ST ST 5343 S BISHOP ST 5644 S INDIANA AVE 6638 S MICHIGAN AVE 5333 S HALSTED ST 330 W 58TH ST 722 W 51ST ST 6556 S UNION AVE 5724 S MICHIGAN AVE 5724 S MICHIGAN AVE 728 W 54TH PL 5003 S HALSTED ST 1232 W 50TH ST 742 W 51ST ST 836 W 53RD PL 633 E 63RD ST 5726 S WABASH AVE 5342 S HALSTED ST 5124 S LOOMIS BLVD 5709 S MICHIGAN AVE 5544 S HALSTED ST 6711 S EVANS AVE 5544 S HALSTED ST 6711 S EVANS AVE 5544 S HALSTED ST 5740 S LA SALLE ST 512 S SABERDEEN ST 815 W 53RD PL 5520 S EMERALD AVE 5305 S ABERDEEN ST 5145 S LAFLIN ST 5305 S EMERALD AVE 5305 S ABERDEEN ST 5145 S LAFLIN ST 5303 S EMERALD AVE 5305 S ABERDEEN ST 5145 S LAFLIN ST 5303 S EMERALD AVE 5305 S ABERDEEN ST 5145 S LAFLIN ST 5303 S EMERALD AVE 5305 S ABERDEEN ST 5145 S LAFLIN ST 5305 S EMERALD AVE 5305 S ABERDEEN ST 5145 S LAFLIN ST 5305 S EMERALD AVE 5305 S ABERDEEN ST 5145 S LAFLIN ST 5305 S EMERALD AVE 5305 S ABERDEEN ST 5145 S LAFLIN ST 5305 S EMERALD AVE 5305 S ABERDEEN ST 5145 S LAFLIN ST 5305 S EMERALD AVE 5305 S ABERDEEN ST 5145 S LAFLIN ST 5305 S EMERALD AVE 5305 S ABERDEEN ST 5424 S W 515T ST 5922 S LAFAYETTE AVE | Owned by City | | RT-4 RS-3 RS-3 RS-3 RT-4 RM-5 RS-3 RS-3 RT-4 RM-5 RS-3 B3-2 RS-3 B3-3 RT-4 RM-5 RS-3 B3-2 RS-3 RS-3 RS-3 RS-3 RS-3 RS-3 RS-3 RS-3 | 20 NEW CITY 20 NEW CITY 20 WASHINGTON PARK 20 GREATER GRAND CROSSING 20 NEW CITY 20 ENGLEWOOD 20 NEW CITY 20 ENGLEWOOD 20 WASHINGTON PARK 20 NEW CITY | Unverified Unverified Unverified Unverified Unverified Unverified Unverified Partially Verified Partially Verified Partially Verified Unverified Unverified Unverified Unverified Unverified Unverified Partially Verified Partially Verified Partially Verified Unverified Unverified Unverified Unverified Unverified Partially Verified Partially Verified Partially Verified Partially Verified Unverified | | |
| 20-08-404-011-0000 20-08-315-022-0000 20-15-109-051-0000 20-12-105-046-0000 20-09-316-013-0000 20-113-033-0000 20-113-033-0000 20-114-003-0000 20-09-113-003-0000 20-09-113-002-0000 20-09-113-029-0000 20-09-113-029-0000 20-08-123-031-0000 20-08-123-031-0000 20-15-113-029-0000 20-15-113-029-0000 20-15-113-029-0000 20-15-115-002-0000 20-15-115-002-0000 20-15-115-002-0000 20-16-219-025-0000 20-08-402-025-0000 20-08-402-025-0000 20-08-402-025-0000 20-08-402-025-0000 20-08-402-025-0000 20-08-402-025-0000 20-08-419-035-0000 20-08-419-035-0000 20-08-419-035-0000 20-08-419-035-0000 20-08-316-033-0000 20-08-316-033-0000 20-08-417-003-0000 20-08-417-003-0000 20-08-417-003-0000 20-08-417-003-0000 20-08-417-003-0000 20-08-417-003-0000 20-08-417-003-0000 20-08-417-003-0000 20-08-413-036-0000 20-08-413-036-0000 20-08-313-036-0000 20-08-313-036-0000 | 933 W 51ST ST 5343 S BISHOP ST 5644 S INDIANA AVE 6638 S MICHIGAN AVE 6638 S MICHIGAN AVE 5333 S HALSTED ST 722 W 51ST ST 722 W 51ST ST 722 W 51ST ST 722 W 51ST ST 723 W 54TH PL 5003 S HALSTED ST 1232 W 50TH ST 742 W 51ST ST 836 W 53RD PL 6338 E 63RD ST 5726 S WABASH AVE 5342 S HALSTED ST 1243 L 00MIS BLVD 5709 S MICHIGAN AVE 5342 S HALSTED ST 5124 S LOOMIS BLVD 5709 S MICHIGAN AVE 5343 S ABERDEEN ST 817 W 54TH PL 5113 S ABERDEEN ST 817 W 54TH PL 522 S LA SALLE ST 5424 S HALSTED ST 5424 S HALSTED ST 5436 S LA SALLE ST 5445 S LA SALLE ST 501 W 54TH ST 815 W 53RD PL 5320 S EMERALD AVE 5316 S BISHOP ST 500S S ABERDEEN ST 5145 S LAFLIN ST 5330 S EMERALD AVE 5330 S LAFLIN ST 5330 S EMERALD AVE 5330 S LAFLIN ST 5322 S LAFAIN ST 5330 S LAFLIN ST 5330 S LAFLIN ST 5330 S LAFLIN ST 5330 S LAFLIN ST 5344 S UNION AVE | Owned by City | | RT-4 RS-3 RS-3 RS-3 RS-3 RS-3 RS-3 RS-3 RS-3 | 20 NEW CITY 20 NEW CITY 20 WASHINGTON PARK 20 GREATER GRAND CROSSING 20 NEW CITY 20 ENGLEWOOD 20 NEW CITY 20 ENGLEWOOD 20 WASHINGTON PARK 20 NEW CITY 20 WOODLAWN 20 WASHINGTON PARK 20 NEW CITY 20 WOODLAWN 20 WASHINGTON PARK 20 ENGLEWOOD 20 WOODLAWN 20 NEW CITY 20 NEW CI | Unverified Unverified Unverified Unverified Vinverified Partially Verified Partially Verified Partially Verified Partially Verified Unverified Unverified Unverified Unverified Unverified Partially Verified Partially Verified Partially Verified Unverified Unverified Unverified Unverified Unverified Unverified Unverified Unverified Partially Verified Partially Verified Unverified Partially Verified Unverified Partially Verified Unverified Partially Verified Unverified Verified Verified Verified Verified Verified Verified Verified | | |
| 20-08-404-011-0000 20-08-315-022-0000 20-10-10-09-051-0000 20-22-105-046-0000 20-09-316-013-0000 20-09-316-013-0000 20-09-113-037-0000 20-09-113-037-0000 20-09-113-037-0000 20-09-113-002-0000 20-09-113-002-0000 20-09-113-002-0000 20-09-113-002-0000 20-09-113-002-0000 20-113-002-0000 20-113-002-0000 20-113-002-0000 20-113-002-0000 20-113-002-0000 20-113-002-0000 20-113-002-0000 20-08-402-002-0000 20-08-402-002-0000 20-08-402-002-0000 20-08-402-002-0000 20-08-402-002-0000 20-08-402-002-0000 20-08-402-002-0000 20-08-402-002-0000 20-08-403-003-0000 20-08-413-003-0000 20-08-413-003-0000 20-08-417-003-0000 20-08-417-003-0000 20-08-417-003-0000 20-08-417-003-0000 20-08-313-036-0000 20-08-313-036-0000 20-08-313-036-0000 20-08-313-036-0000 20-08-313-036-0000 20-16-113-036-0000 20-16-113-036-0000 20-16-113-036-0000 20-16-113-036-0000 20-16-113-036-0000 | 933 W 51ST ST 5343 S BISHOP ST 5644 S INDIANA AVE 6638 S MICHIGAN AVE 5333 S HALSTED ST 330 W 58TH ST 722 W 51ST ST 6556 S UNION AVE 5724 S MICHIGAN AVE 5724 S MICHIGAN AVE 728 W 54TH PL 5003 S HALSTED ST 1232 W 50TH ST 742 W 51ST ST 1232 W 50TH ST 742 W 51ST ST 836 W 53RD PL 633 E 63RD ST 5726 S WABASH AVE 5342 S HALSTED ST 5726 S WABASH AVE 5342 S HALSTED ST 5124 S LOOMIS BLVD 5709 S MICHIGAN AVE 5544 S HALSTED ST 6711 S EVANS AVE 5153 S ABERDEEN ST 817 W 54TH PL 5911 S WABASH AVE 5829 S LA SALLE ST 5424 S HALSTED ST 5740 S LA SALLE ST 901 W 54TH ST 815 W 53RD PL 5520 S EMERALD AVE 5305 S ABERDEEN ST 5145 S LAFLIN ST 5153 S ABERDEEN ST 5145 S LAFLIN ST 5150 S SABERDEEN ST 5145 S LAFLIN ST 5150 S ABERDEEN ST 5145 S LAFLIN ST 5005 S ABERDEEN ST 5145 S LAFLIN ST 5303 S EMERALD AVE 5305 S ABERDEEN ST 5445 W 51ST ST 5922 S LAFAVETTE AVE 5330 S LAFLIN ST 5744 S UNION AVE | Owned by City | | RT-4 RS-3 RS-3 RS-3 RT-4 RM-5 RS-3 RS-3 RT-4 RM-5 RS-3 B3-2 RS-3 C1-2 RT-4 RM-5 RS-3 B3-2 RS-3 RS-3 RS-3 RS-3 RS-3 RS-3 RS-3 RS-3 | 20 NEW CITY 20 NEW CITY 20 WASHINGTON PARK 20 GREATER GRAND CROSSING 20 NEW CITY 20 ENGLEWOOD 20 NEW CITY 20 ENGLEWOOD 20 WASHINGTON PARK 20 NEW CITY 20 WOODLAWN 20 WASHINGTON PARK 20 NEW CITY 20 NE | Unverified Unverified Unverified Unverified Unverified Unverified Partially Verified Partially Verified Partially Verified Unverified Unverified Unverified Unverified Unverified Unverified Unverified Partially Verified Partially Verified Partially Verified Unverified Unverified Unverified Unverified Unverified Unverified Unverified Partially Verified Partially Verified Partially Verified Unverified Partially Verified Partially Verified Partially Verified | | |
| 20-08-404-011-0000 20-08-315-022-0000 20-15-109-051-0000 20-15-109-051-0000 20-09-316-013-0000 20-09-316-013-0000 20-09-113-037-0000 20-113-037-0000 20-09-113-037-0000 20-09-113-037-0000 20-09-113-037-0000 20-09-113-037-0000 20-09-113-037-0000 20-09-113-037-0000 20-09-113-037-0000 20-113-037-0000 20-15-113-037-0000 20-15-113-037-0000 20-15-113-037-0000 20-15-113-037-0000 20-15-113-037-0000 20-15-113-037-0000 20-15-113-037-0000 20-15-113-037-0000 20-15-113-037-0000 20-15-113-037-0000 20-16-219-025-0000 20-16-219-025-0000 20-16-219-025-0000 20-16-219-035-0000 20-16-219-035-0000 20-16-219-035-0000 20-08-437-035-0000 20-08-437-035-0000 20-08-314-033-0000 20-08-314-033-0000 20-08-316-033-0000 20-08-417-003-0000 20-08-417-003-0000 20-08-417-003-0000 20-08-417-003-0000 20-08-413-036-0000 20-08-413-036-0000 20-08-413-036-0000 20-08-413-036-0000 20-16-113-036-0000 20-16-113-036-0000 20-16-113-036-0000 20-16-113-036-0000 20-16-100-037-0000 | 933 W 51ST ST 5343 S BISHOP ST 5644 S INDIANA AVE 6638 S MICHIGAN AVE 5333 S HALSTED ST 330 W 58TH ST 722 W 51ST ST 6556 S UNION AVE 5724 S MICHIGAN AVE 728 W 54TH PL 5003 S HALSTED ST 1232 W 50TH ST 742 W 51ST ST 836 W 53RD PL 633 E 63RD ST 5726 S WABASH AVE 5342 S HALSTED ST 5124 S LOOMIS BLVD 5709 S MICHIGAN AVE 5342 S HASTED ST 5124 S LOOMIS BLVD 5709 S MICHIGAN AVE 5435 S ABERDEEN ST 817 W 54TH PL 5911 S WABASH AVE 5829 S LA SALLE ST 901 W 54TH ST 5740 S LA SALLE ST 901 W 54TH ST 815 W 53RD PL 5520 S EMERALD AVE 5316 S BISHOP ST 5130 S S ABERDEEN ST 815 W 53RD PL 5520 S EMERALD AVE 5316 S BISHOP ST 5330 S LAFAVETTE AVE | Owned by City | | RT-4 RS-3 RS-3 RS-3 RS-3 RS-3 RS-3 RS-3 RS-3 | 20 NEW CITY 20 NEW CITY 20 WASHINGTON PARK 20 GREATER GRAND CROSSING 20 NEW CITY 20 ENGLEWOOD 20 NEW CITY 20 ENGLEWOOD 20 NEW CITY 20 WOODLAWN 20 WASHINGTON PARK 20 NEW CITY 20 NEW CITY 20 NEW CITY 20 WASHINGTON PARK 20 ENGLEWOOD 20 WOODLAWN 20 NEW CITY 20 WASHINGTON PARK 20 ENGLEWOOD 20 NEW CITY 20 NEW CITY 20 ENGLEWOOD 20 NEW CITY 20 | Unverified Unverified Unverified Unverified Unverified Vnverified Partially Verified Partially Verified Partially Verified Partially Verified Unverified Partially Verified Partially Verified Partially Verified Unverified Partially Verified | | |
| 20-08-404-011-0000 20-08-315-022-0000 20-15-109-051-0000 20-12-105-046-0000 20-09-316-013-0000 20-113-033-0000 20-113-033-0000 20-114-003-0000 20-09-113-032-0000 20-09-113-002-0000 20-09-113-022-0000 20-09-113-022-0000 20-09-113-022-0000 20-08-12-003-0000 20-15-113-022-0000 20-15-113-022-0000 20-15-113-022-0000 20-15-113-022-0000 20-15-113-022-0000 20-15-113-022-0000 20-16-219-023-0000 20-16-219-023-0000 20-08-402-020-0000 20-08-402-020-0000 20-08-402-020-0000 20-08-402-020-0000 20-08-413-031-0000 20-08-413-031-0000 20-08-413-031-0000 20-08-413-031-0000 20-08-413-031-0000 20-08-413-031-0000 20-08-413-031-0000 20-08-413-031-0000 20-08-413-031-0000 20-08-413-031-0000 20-08-413-031-0000 20-08-413-031-0000 20-08-413-031-0000 20-08-413-031-0000 20-08-413-031-0000 20-08-413-031-0000 20-08-413-031-0000 20-08-413-031-0000 20-08-413-031-0000 20-08-413-031-0000 20-08-413-031-0000 20-08-413-031-0000 20-08-413-031-0000 20-08-413-031-0000 20-08-413-031-0000 20-08-413-031-0000 20-08-413-031-0000 20-08-413-031-0000 20-08-413-031-0000 20-08-413-031-0000 20-08-413-031-0000 20-08-413-031-0000 20-08-413-031-0000 20-08-413-031-0000 20-08-413-031-0000 20-08-413-031-0000 20-08-413-031-0000 20-08-413-031-0000 | 933 W 51ST ST 5343 S BISHOP ST 5644 S INDIANA AVE 6638 S MICHIGAN AVE 6638 S MICHIGAN AVE 5333 S HALSTED ST 722 W 51ST ST 722 W 51ST ST 722 W 51ST ST 722 W 51ST ST 723 W 51ST ST 724 S W 54TH PL 5003 S HALSTED ST 1232 W 50TH ST 742 W 51ST ST 836 W 53RD PL 633 E 63RD ST 742 W 51ST ST 836 W 53RD PL 633 E 63RD ST 5726 S WABASH AVE 5342 S HALSTED ST 5124 S LOOMIS BLVD 5709 S MICHIGAN AVE 5343 S HALSTED ST 5141 S EVANS AVE 5133 S ABERDEEN ST 817 W 54TH PL 5191 S WABASH AVE 5829 S LA SALLE ST 5424 S HALSTED ST 5424 S HALSTED ST 5426 S RISHOP ST 5005 S ABERDEEN ST 815 W 53RD PL 5320 S EMERALD AVE 5316 S BISHOP ST 5005 S ABERDEEN ST 5145 S LAFLIN ST 5330 S EMERALD AVE 5316 S BISHOP ST 5305 S ABERDEEN ST 845 W 51ST ST 5922 S LAFAIN ST 5330 S LAFLIN ST 5330 S LAFLIN ST 5744 S UNION AVE 5514 S EMERALD AVE 5314 S EMERALD AVE 5315 ST PL | Owned by City | | RT-4 RS-3 RS-3 RS-3 RS-3 RS-3 RS-3 RS-3 RS-3 | 20 NEW CITY 20 NEW CITY 20 WASHINGTON PARK 20 GREATER GRAND CROSSING 20 NEW CITY 20 ENGLEWOOD 20 NEW CITY 20 ENGLEWOOD 20 WASHINGTON PARK 20 NEW CITY 20 WOODLAWN 20 WASHINGTON PARK 20 NEW CITY 20 WOODLAWN 20 WASHINGTON PARK 20 ENGLEWOOD 20 WOODLAWN 20 NEW CITY | Unverified Unverified Unverified Unverified Vinverified Partially Verified Partially Verified Partially Verified Partially Verified Unverified Unverified Unverified Unverified Unverified Partially Verified Partially Verified Unverified Unverified Unverified Unverified Unverified Unverified Partially Verified Partially Verified Partially Verified Unverified Partially Verified Unverified Unverified Partially Verified Unverified Partially Verified Unverified Unverified Unverified | | |
| 20-08-404-011-0000 20-08-315-022-0000 20-10-15-109-051-0000 20-12-105-046-0000 20-09-316-013-0000 20-09-316-013-0000 20-09-113-037-0000 20-09-113-037-0000 20-09-113-037-0000 20-09-324-029-0000 20-09-324-029-0000 20-09-113-029-0000 20-09-113-029-0000 20-09-113-029-0000 20-109-113-029-0000 20-109-113-029-0000 20-109-113-029-0000 20-109-113-029-0000 20-109-113-029-0000 20-109-113-029-0000 20-109-113-029-0000 20-109-113-029-0000 20-109-113-010-0000 20-113-010-0000 20-113-010-0000 20-113-010-0000 20-113-010-0000 20-113-010-0000 20-113-010-0000 20-113-010-0000 20-113-010-0000 20-113-010-0000 20-113-010-0000 20-113-010-0000 20-113-010-0000 20-113-010-0000 20-08-113-0000 20-08-113-0000 20-08-113-0000 20-08-113-0000 20-08-113-0000 20-08-113-0000 20-08-113-0000 20-08-113-0000 20-08-113-0000 20-08-113-0000 20-08-113-0000 20-08-113-036-0000 20-08-113-036-0000 20-08-113-036-0000 20-08-113-036-0000 20-08-113-036-0000 20-08-113-036-0000 20-08-113-036-0000 20-08-113-036-0000 20-08-113-036-0000 20-08-113-036-0000 20-08-120-027-0000 | 933 W 51ST ST 5343 S BISHOP ST 5644 S INDIANA AVE 6638 S MICHIGAN AVE 5333 S HALSTED ST 330 W 58TH ST 722 W 51ST ST 722 W 51ST ST 6556 S UNION AVE 5724 S MICHIGAN AVE 728 W 51ST ST 1232 W 50TH ST 742 W 54TH PL 5003 S HALSTED ST 1232 W 50TH ST 742 W 51ST ST 836 W 53RD PL 633 E 63RD ST 5726 S WABASH AVE 5342 S HALSTED ST 5124 S LOOMIS BLVD 5709 S MICHIGAN AVE 5749 S MICHIGAN AVE 5345 S HALSTED ST 6711 S EVANS AVE 5133 S ABERDEEN ST 817 W 54TH PL 5911 S WABASH AVE 5829 S LA SALLE ST 5424 S HALSTED ST 5740 S LA SALLE ST 901 W 54TH ST 815 W 53RD PL 5520 S EMERALD AVE 5305 S ABERDEEN ST 5145 S LAFLIN ST 5005 S ABERDEEN ST 5145 S LAFLIN ST 5030 S EMERALD AVE 5330 S EMERALD AVE 5330 S LAFLIN ST 5744 S UNION AVE 5514 S EMERALD AVE | Owned by City | | RT-4 RS-3 RS-3 RS-3 RS-3 RT-4 RM-5 RS-3 RS-3 RT-4 RM-5 RS-3 B3-2 RS-3 C1-2 RT-4 RM-5 RS-3 RS-3 RS-3 RS-3 RS-3 RS-3 RS-3 RS-3 | 20 NEW CITY 20 NEW CITY 20 WASHINGTON PARK 20 GREATER GRAND CROSSING 20 NEW CITY 20 ENGLEWOOD 20 NEW CITY 20 ENGLEWOOD 20 WASHINGTON PARK 20 NEW CITY | Unverified Unverified Unverified Unverified Unverified Unverified Partially Verified Partially Verified Partially Verified Unverified Unverified Unverified Unverified Unverified Unverified Partially Verified Partially Verified Partially Verified Unverified Unverified Unverified Unverified Unverified Partially Verified Partially Verified Partially Verified Unverified | | |
| 20-08-404-011-0000 20-08-315-022-0000 20-15-109-051-0000 20-12-105-046-0000 20-09-316-013-0000 20-09-316-013-0000 20-09-113-037-0000 20-113-037-0000 20-09-113-037-0000 20-09-113-037-0000 20-09-113-002-0000 20-09-113-029-0000 20-08-123-031-0000 20-15-113-027-0000 20-15-113-027-0000 20-15-113-027-0000 20-15-113-027-0000 20-15-113-027-0000 20-15-113-027-0000 20-15-113-027-0000 20-15-113-027-0000 20-15-113-027-0000 20-15-113-027-0000 20-15-113-027-0000 20-16-219-021-0000 20-16-219-021-0000 20-16-219-025-0000 20-16-219-025-0000 20-16-219-025-0000 20-16-219-025-0000 20-16-219-025-0000 20-16-219-025-0000 20-16-219-025-0000 20-16-219-025-0000 20-16-219-025-0000 20-16-219-025-0000 20-16-219-03-0000 20-08-427-023-0000 20-08-427-023-0000 20-08-417-003-0000 20-08-314-033-0000 20-08-314-033-0000 20-08-314-033-0000 20-08-315-036-0000 20-16-113-036-0000 20-16-113-036-0000 20-16-113-036-0000 20-16-113-036-0000 20-16-113-036-0000 20-08-421-0227-0000 20-08-421-0227-0000 20-08-421-0227-0000 20-08-421-0227-0000 20-08-421-0227-0000 20-08-421-0227-0000 20-08-421-0227-0000 20-08-421-0227-0000 | 933 W 51ST ST 5343 S BISHOP ST 5644 S INDIANA AVE 6638 S MICHIGAN AVE 6638 S MICHIGAN AVE 5333 S HALSTED ST 320 W 58TH ST 722 W 51ST ST 6556 S UNION AVE 728 W 54TH PL 5003 S HALSTED ST 1232 W 50TH ST 742 W 51ST ST 836 W 53RD PL 633 E 63RD ST 5726 S WABASH AVE 5342 S HALSTED ST 5124 S LOOMIS BLVD 5709 S MICHIGAN AVE 5749 S MICHIGAN AVE 5759 S MICHIGAN AVE 5769 S LA SALLE ST 5760 S LA SALLE ST 5760 S LA SALLE ST 5760 S A BERDEEN ST 5769 S MICHIGAN AVE 5316 S BISHOP ST 5306 S ABERDEEN ST 5145 S LAFLIN ST 5330 S LAFROVERN ST 5764 S UNION AVE 5514 S EMERALD AVE 5330 S LAFLIN ST 5764 S UNION AVE 5514 S EMERALD AVE 5330 S LAFLIN ST 5764 S UNION AVE 5514 S EMERALD AVE 5330 S LAFLIN ST 5764 S UNION AVE 5514 S EMERALD AVE 5330 S LAFLIN ST 5764 S UNION AVE 5514 S EMERALD AVE 5330 S LAFLIN ST 5764 S UNION AVE 5514 S EMERALD AVE 5330 S LAFLIN ST 5764 S UNION AVE 5514 S EMERALD AVE 5330 S LAFLIN ST 5764 S UNION AVE 5514 S EMERALD AVE 5330 S LAFLIN ST 5764 S UNION AVE 5514 S EMERALD AVE 5330 S LAFLIN ST 5764 S UNION AVE 5514 S EMERALD AVE 5330 S LAFLIN ST 5764 S UNION AVE 5515 S STEWART AVE | Owned by City | | RT-4 RS-3 RS-3 RS-3 RS-3 RS-3 RS-3 RS-3 RS-3 | 20 NEW CITY 20 NEW CITY 20 WASHINGTON PARK 20 GREATER GRAND CROSSING 20 NEW CITY 20 ENGLEWOOD 20 NEW CITY 20 ENGLEWOOD 20 NEW CITY 20 WOODLAWN 20 WASHINGTON PARK 20 NEW CITY 20 WASHINGTON PARK 20 ENGLEWOOD 20 WOODLAWN 20 NEW CITY 20 ROBER CITY 20 ENGLEWOOD 20 NEW CITY 20 ENGLEWOOD 20 NEW CITY | Unverified Unverified Unverified Unverified Unverified Vinverified Partially Verified Partially Verified Partially Verified Partially Verified Unverified Partially Verified Partially Verified Partially Verified Partially Verified Unverified | | |
| 20-08-404-011-0000 20-08-315-022-0000 20-10-15-109-051-0000 20-10-15-109-051-0000 20-09-316-013-0000 20-09-316-013-0000 20-09-316-013-0000 20-09-113-037-0000 20-15-114-005-0000 20-09-324-029-0000 20-08-123-031-0000 20-09-113-029-0000 20-08-123-031-0000 20-08-123-031-0000 20-08-20-205-0000 20-15-113-027-0000 20-15-113-027-0000 20-18-20-205-0000 20-18-303-031-0000 20-18-115-002-0000 20-18-20-205-0000 20-18-303-031-0000 20-18-20-205-0000 20-18-205-0000 20-18-205-0000 20-18-205-0000 20-18-205-0000 20-18-205-0000 20-18-205-0000 20-18-205-0000 20-18-205-0000 20-18-303-0000 20-18-303-0000 20-18-303-0000 20-18-303-0000 20-18-303-0000 20-18-303-0000 20-18-303-0000 20-18-303-0000 20-18-303-0000 20-08-313-036-0000 20-08-313-036-0000 20-16-100-037-0000 20-16-100-037-0000 20-16-100-037-0000 20-16-100-037-0000 20-16-100-037-0000 20-16-100-037-0000 20-16-100-037-0000 20-16-100-037-0000 20-16-100-037-0000 20-16-100-037-0000 20-16-100-037-0000 20-16-100-037-0000 20-16-100-037-0000 20-08-425-025-0000 20-08-425-025-0000 20-08-425-025-0000 20-08-425-025-0000 20-08-425-025-0000 20-08-425-025-0000 20-08-425-025-0000 20-08-425-025-0000 20-08-425-025-0000 | 933 W 51ST ST 5343 S BISHOP ST 5644 S INDIANA AVE 6638 S MICHIGAN AVE 6538 S MICHIGAN AVE 5333 S HALSTED ST 330 W 58TH ST 722 W 51ST ST 6556 S UNION AVE 55724 S MICHIGAN AVE 728 W 51T ST 1232 W 50TH ST 742 W 51T ST 1232 W 50TH ST 742 W 51T ST 1232 W 50TH ST 742 W 51ST ST 1232 W 50TH ST 1234 S LASALLE ST 134 S LASALLE ST 135 A SABRODEN ST 135 S ABERDEEN ST 135 S ABERDEEN ST 1345 S LAFLIN ST 1350 S EMERALD AVE 1330 S LAFLIN ST 15744 S UNION AVE 1514 S EMERALD AVE 1314 S LAFLIN ST 15744 S UNION AVE 1514 S EMERALD AVE 1142 W GARFIELD BILD 118 W 51ST PL 130 W 53RD PL 1529 S STEWART AVE 522 S LA SALLE ST | Owned by City | | RT-4 RS-3 RS-3 RS-3 RS-3 RS-3 RS-3 RS-3 RS-3 | 20 NEW CITY 20 NEW CITY 20 WASHINGTON PARK 20 GREATER GRAND CROSSING 20 NEW CITY 20 ENGLEWOOD 20 NEW CITY 20 ENGLEWOOD 20 WASHINGTON PARK 20 NEW CITY 20 WOODLAWN 20 WASHINGTON PARK 20 ENGLEWOOD 20 WASHINGTON PARK 20 EW CITY 20 NEW CIT | Unverified Unverified Unverified Unverified Unverified Unverified Partially Verified Partially Verified Partially Verified Partially Verified Unverified Unverified Unverified Unverified Partially Verified Partially Verified Partially Verified Partially Verified Partially Verified Partially Verified Unverified | | |
| 20-08-404-011-0000 20-08-315-022-0000 20-15-109-051-0000 20-12-105-046-0000 20-09-316-013-0000 20-09-316-013-0000 20-09-113-037-0000 20-113-037-0000 20-09-113-037-0000 20-09-113-037-0000 20-09-113-002-0000 20-09-113-029-0000 20-08-123-031-0000 20-15-113-027-0000 20-15-113-027-0000 20-15-113-027-0000 20-15-113-027-0000 20-15-113-027-0000 20-15-113-027-0000 20-15-113-027-0000 20-15-113-027-0000 20-15-113-027-0000 20-15-113-027-0000 20-15-113-027-0000 20-16-219-021-0000 20-16-219-021-0000 20-16-219-025-0000 20-16-219-025-0000 20-16-219-025-0000 20-16-219-025-0000 20-16-219-025-0000 20-16-219-025-0000 20-16-219-025-0000 20-16-219-025-0000 20-16-219-025-0000 20-16-219-025-0000 20-16-219-03-0000 20-08-427-023-0000 20-08-427-023-0000 20-08-417-003-0000 20-08-314-033-0000 20-08-314-033-0000 20-08-314-033-0000 20-08-315-036-0000 20-16-113-036-0000 20-16-113-036-0000 20-16-113-036-0000 20-16-113-036-0000 20-16-113-036-0000 20-08-421-0227-0000 20-08-421-0227-0000 20-08-421-0227-0000 20-08-421-0227-0000 20-08-421-0227-0000 20-08-421-0227-0000 20-08-421-0227-0000 20-08-421-0227-0000 | 933 W 51ST ST 5343 S BISHOP ST 5644 S INDIANA AVE 6638 S MICHIGAN AVE 6638 S MICHIGAN AVE 5333 S HALSTED ST 320 W 58TH ST 722 W 51ST ST 6556 S UNION AVE 728 W 54TH PL 5003 S HALSTED ST 1232 W 50TH ST 742 W 51ST ST 836 W 53RD PL 633 E 63RD ST 5726 S WABASH AVE 5342 S HALSTED ST 5124 S LOOMIS BLVD 5709 S MICHIGAN AVE 5749 S MICHIGAN AVE 5759 S MICHIGAN AVE 5769 S LA SALLE ST 5760 S LA SALLE ST 5760 S LA SALLE ST 5760 S A BERDEEN ST 5769 S MICHIGAN AVE 5316 S BISHOP ST 5306 S ABERDEEN ST 5145 S LAFLIN ST 5330 S LAFROVERN ST 5764 S UNION AVE 5514 S EMERALD AVE 5330 S LAFLIN ST 5764 S UNION AVE 5514 S EMERALD AVE 5330 S LAFLIN ST 5764 S UNION AVE 5514 S EMERALD AVE 5330 S LAFLIN ST 5764 S UNION AVE 5514 S EMERALD AVE 5330 S LAFLIN ST 5764 S UNION AVE 5514 S EMERALD AVE 5330 S LAFLIN ST 5764 S UNION AVE 5514 S EMERALD AVE 5330 S LAFLIN ST 5764 S UNION AVE 5514 S EMERALD AVE 5330 S LAFLIN ST 5764 S UNION AVE 5514 S EMERALD AVE 5330 S LAFLIN ST 5764 S UNION AVE 5514 S EMERALD AVE 5330 S LAFLIN ST 5764 S UNION AVE 5514 S EMERALD AVE 5330 S LAFLIN ST 5764 S UNION AVE 5515 S STEWART AVE | Owned by City | | RT-4 RS-3 RS-3 RS-3 RS-3 RS-3 RS-3 RS-3 RS-3 | 20 NEW CITY 20 NEW CITY 20 WASHINGTON PARK 20 GREATER GRAND CROSSING 20 NEW CITY 20 ENGLEWOOD 20 NEW CITY 20 ENGLEWOOD 20 NEW CITY 20 WOODLAWN 20 WASHINGTON PARK 20 NEW CITY 20 WASHINGTON PARK 20 ENGLEWOOD 20 WOODLAWN 20 NEW CITY 20 ROBER CITY 20 ENGLEWOOD 20 NEW CITY 20 ENGLEWOOD 20 NEW CITY | Unverified Unverified Unverified Unverified Unverified Vinverified Partially Verified Partially Verified Partially Verified Partially Verified Unverified Partially Verified Partially Verified Partially Verified Partially Verified Unverified | | |

| 20-16-221-011-0000 | | | | | | |
|--------------------------------------------------------------------------------------------------------------------------------------------------------------------------------------------------------------------------------------------------------------------------------------------------------------------------------------------------------------------------------------------------------------------------------------------------------------------------------------------------------------------------------------------------------------------------------------------------------------------------------------------------------------------------------------------------------------------------------------------------------------------------------------------------------------------------------------------------------------------------------------------------------------------------------------------------------------------------------------|-----------------------------------------------------------------------------------------------------------------------------------------------------------------------------------------------------------------------------------------------------------------------------------------------------------------------------------------------------------------------------------------------------------------------------------------------------------------------------------------------------------------------------------------------------------------------------------------------------------------------------------------------------------------------------------------------------------------------------------------------------------------------------------------|-----------------------------------------------------------------------------------------------------------------------------------------------------------------------------------------------------------------------------------------------------------------------------------------------------------------------------------------------------------------------------------------------------------------------------------------------------------------------------------------------------------------------------------------------------------------------------------------------------------------------------------------------------------------------------------------------------------------------------------------------------------------------------------------------------------------------------------------------------------------------------------------------------------------------------------------------------------------------------------------------------------------------------------------------------------------------------------------------------------------------------------------------------------------------------------------------------------|----------------------------------------------------------------------------------------------------------------------------------------------|--------------------------------------------------------------------------------------------------------------------------------------------------------------------------------------------------------------------------------------------------------------------------------------------------------------------------------------------------------------------------------------------------------------------------------------------------------------------------------------------------------------------------------------------------------------------------------------------------------------------------------------------------------------------------------------------------------------------------------------------------------------------------------------------------------------------------------------------------------------------------------------------------------------------------------------------------------------------------------------------------------------------------------------------------------------------------------------------------------------------------------------------------------------------------------------------------------------------------------------------------------------------------------------------------------------------------------------------------------------------------------------------------------------------------------------------------------------------------------------------------------------------------------------------------------------------------------------------------------------------------------------------------------------------------------------------------------------------------------------------------------------------------------------------------------------------------------------------------------------------------------------------------------------------------------------------------------------------------------------------------------------------------------------------------------------------------------------------------------------------------------|--------------------------------------------------------------------------------------------------------------------------------------------------------------------------------------------------------------------------------------------------------------------------------------------------------------------------------------------------------------------------------------------------------------------------------------------------------------------------------------------------------------------------------------------------------------------------------------------------------------------------------------------------------------------------------------------------------------------------------------------------------------------------------------------------------------------------------------------------------------------------------------------------------------------------------------------------------------------------------------------------------------------------------------------------------------------------------------------------------------------------------------------------------------------------------------------------------------------------------------------------------------------------------------------------------------------------------------------------------------------------------------------------------------------------------------------------------------------------------------------------------------------------------------------------------------------------------------------------------------------------------------------------------------------------------------------------------------------------------------------------------------------------------------------------------------------------------------------------------------------------------------------------------------------------------------------------------------------------------------------------------------------------------------------------------------------------------------------------------------------------------|-----------------------------------------------------|
| | 5757 S LAFAYETTE AVE | Owned by City - | RS-3 | 20 WASHINGTON PARK | Partially Verified - | - |
| 20-08-409-003-0000 | 5207 S MAY ST | Owned by City - | RS-3 | 20 NEW CITY | Unverified - | - |
| 20-08-415-046-0000 | 5350 S MAY ST | Owned by City - | RS-3 | 20 NEW CITY | Unverified - | - |
| 20-23-109-047-0000 | 6468 S UNIVERSITY AVE | Owned by City - | B1-2 | 20 WOODLAWN | Unverified - | - |
| 20-08-127-043-0000 | 1410 W 51ST ST | Owned by City - | B3-2 | 20 NEW CITY | Partially Verified - | - |
| 20-16-217-002-0000 | 5803 S PRINCETON AVE | Owned by City - | RS-3 | 20 ENGLEWOOD | Unverified - | - |
| 20-17-207-004-0000 | 5521 S GREEN ST | Owned by City - | RS-3 | 20 ENGLEWOOD | Partially Verified - | - |
| 20-08-313-034-0000 20-16-213-009-0000 | 5326 S LAFLIN ST 5723 S LA SALLE ST | Owned by City - Owned by City - | RS-3 RS-3 | 20 NEW CITY 20 ENGLEWOOD | Unverified - Partially Verified - | - |
| 20-08-216-044-0000 | 1040 W 51ST ST | Owned by City - | B3-2 | 20 NEW CITY | Unverified - | |
| 20-08-403-023-0000 | 5145 S CARPENTER ST | Owned by City - | RS-3 | 20 NEW CITY | Partially Verified - | |
| 20-16-405-001-0000 | 5901 S LA SALLE ST | Owned by City - | RS-3 | 20 ENGLEWOOD | Unverified - | - |
| 20-08-219-035-0000 | 816 W 50TH PL | Owned by City - | RS-3 | 20 NEW CITY | Unverified - | - |
| 20-16-220-044-0000 | 5824 S LAFAYETTE AVE | Owned by City - | RS-3 | 20 WASHINGTON PARK | Unverified - | - |
| 20-16-101-043-0000 | 5520 S UNION AVE | Owned by City - | RS-3 | 20 ENGLEWOOD | Unverified - | - |
| 20-16-219-044-0000 | 5760 S PERRY AVE | Owned by City - | M1-1 | 20 WASHINGTON PARK | Unverified - | - |
| 20-08-215-002-0000 | 5005 S MAY ST | Owned by City - | RS-3 | 20 NEW CITY | Unverified - | - |
| 20-15-408-008-0000 | 6141 S DR MARTIN LUTHER KING JR DR | Owned by City - | RM-5 | 20 WOODLAWN | Partially Verified - | - |
| 20-15-404-006-0000 | 6000 S ST LAWRENCE AVE | Owned by City - | RM-5 | 20 WOODLAWN | Partially Verified - | - |
| 20-09-316-011-0000 20-08-403-018-0000 | 5329 S HALSTED ST | Owned by City - | C1-2 | 20 NEW CITY | Unverified - Unverified - | - |
| 20-08-403-018-0000 | 5131 S CARPENTER ST 5344 S HALSTED ST | Owned by City - Owned by City - | RS-3 C1-2 | 20 NEW CITY 20 NEW CITY | Partially Verified - | |
| 20-16-402-006-0000 | 337 W 59TH PL | Owned by City - | RS-3 | 20 ENGLEWOOD | Partially Verified - | _ |
| 20-17-207-009-0000 | 5545 S GREEN ST | Owned by City - | RS-3 | 20 ENGLEWOOD | Unverified - | - |
| 20-16-219-051-0000 | 140 W 59TH ST | Owned by City - | RS-3 | 20 ENGLEWOOD | Partially Verified - | - |
| 20-17-214-011-0000 | 5637 S PEORIA ST | Owned by City - | RS-3 | 20 ENGLEWOOD | Partially Verified - | - |
| 20-08-407-010-0000 | 831 W 51ST PL | Owned by City - | RS-3 | 20 NEW CITY | Partially Verified - | - |
| 20-08-410-022-0000 | 5253 S ABERDEEN ST | Owned by City - | RS-3 | 20 NEW CITY | Partially Verified - | - |
| 20-08-402-012-0000 | 5129 S ABERDEEN ST | Owned by City - | RS-3 | 20 NEW CITY | Unverified - | - |
| 20-16-122-029-0000 | 5846 S LOWE AVE | Owned by City - | RS-3 | 20 ENGLEWOOD | Unverified - | - |
| 20-16-404-013-0000 | 5941 S WENTWORTH AVE | Owned by City - | C1-1 | 20 ENGLEWOOD | Unverified - | - |
| 20-22-402-043-0000 | 551 E 67TH ST | Owned by City - | B3-2 | 20 WOODLAWN | Partially Verified - | - |
| 20-16-406-036-0000 20-08-410-007-0000 | 5928 S STATE ST 5215 S ABERDEEN ST | Owned by City - Owned by City - | C1-2 RS-3 | 20 WASHINGTON PARK 20 NEW CITY | Unverified - Unverified - | - |
| 20-16-100-032-0000 | 5633 S HALSTED ST | Owned by City - | C1-2 | 20 ENGLEWOOD | Partially Verified - | |
| 20-09-308-031-0000 | 5230 S EMERALD AVE | Owned by City - | RS-3 | 20 NEW CITY | Partially Verified - | |
| 20-16-115-026-0000 | 5710 S WALLACE ST | Owned by City - | M1-2 | 20 ENGLEWOOD | Partially Verified - | - |
| 20-08-130-016-0000 | 5041 S THROOP ST | Owned by City - | RS-3 | 20 NEW CITY | Unverified - | - |
| 20-22-203-007-0000 | 549 E 63RD ST | Owned by City - | B3-3 | 20 WOODLAWN | Partially Verified - | - |
| 20-08-302-035-0000 | 5138 S BISHOP ST | Owned by City - | RS-3 | 20 NEW CITY | Unverified - | - |
| 20-16-219-010-0000 | 5761 S LA SALLE ST | Owned by City - | RS-3 | 20 ENGLEWOOD | Unverified - | - |
| 20-08-426-021-0000 | 5416 S MORGAN ST | Owned by City - | RS-3 | 20 NEW CITY | Unverified - | - |
| 20-16-220-021-0000 | 5819 S PERRY AVE | Owned by City - | RS-3 | 20 WASHINGTON PARK | Unverified - | - |
| 20-16-216-017-0000 | 317 W 58TH ST | Owned by City - | RS-3 | 20 ENGLEWOOD | Unverified - | - |
| 20-08-217-040-0000 | 1018 W 51ST ST | Owned by City - Owned by City - | B3-2 RS-3 | 20 NEW CITY 20 NEW CITY | Unverified - Partially Verified - | - |
| 20-08-428-018-0000 20-08-218-043-0000 | 815 W 54TH ST 900 W 50TH PL | Owned by City - | RS-3 | 20 NEW CITY | Partially Verified - | |
| 20-08-310-023-0000 | 5201 S LAFLIN ST | Owned by City - | RS-3 | 20 NEW CITY | Unverified - | _ |
| 20-09-308-007-0000 | 5217 S HALSTED ST | Owned by City - | C1-2 | 20 NEW CITY | Partially Verified - | - |
| 20-08-415-044-0000 | 5354 S MAY ST | Owned by City - | RS-3 | 20 NEW CITY | Unverified - | - |
| 20-16-401-009-0000 | 5925 S PRINCETON AVE | Owned by City - | RS-3 | 20 ENGLEWOOD | Partially Verified - | - |
| 20-08-416-015-0000 | 5339 S MAY ST | Owned by City - | RS-3 | 20 NEW CITY | Unverified - | - |
| 20-15-300-016-0000 | 5918 S WABASH AVE | Owned by City - | RT-4 | 20 WASHINGTON PARK | Partially Verified - | - |
| 20-22-407-065-0000 20-08-125-044-0000 | 6700 S DR MARTIN LUTHER KING JR DR 1508 W 51ST ST | Owned by City - Owned by City - | M1-2 B3-2 | 20 GREATER GRAND CROSSING 20 NEW CITY | Partially Verified - Unverified - | - |
| 20-15-101-007-0000 | 5551 S WABASH AVE | Owned by City - | RT-4 | 20 WASHINGTON PARK | Partially Verified - | |
| 20-23-218-005-0000 | 1414 E 65TH PL | Owned by City - | RM-5 | 20 WOODLAWN | Unverified - | _ |
| 20-16-408-020-0000 | 246 W 60TH ST | Owned by City - | RS-3 | 20 ENGLEWOOD | Partially Verified - | - |
| 20-08-216-004-0000 | 5007 S ABERDEEN ST | Owned by City - | RS-3 | 20 NEW CITY | Unverified - | - |
| 20-22-403-002-0000 | 640 E 67TH ST | Owned by City - | RT-4 | 20 WOODLAWN | Partially Verified - | - |
| 20-16-404-034-0000 | 5942 S LA SALLE ST | Owned by City - | RS-3 | 20 ENGLEWOOD | Unverified - | - |
| | | | | | | |
| 20-16-115-002-0000 | 5703 S LOWE AVE | Owned by City - | RS-3 | 20 ENGLEWOOD | Partially Verified - | - |
| 20-09-325-012-0000 | 614 W 54TH PL | Owned by City - | RS-3 | 20 NEW CITY | Partially Verified - | - |
| 20-09-325-012-0000 20-16-221-041-0000 | 614 W 54TH PL 5834 S STATE ST | Owned by City - Owned by City - | RS-3 C1-2 | 20 NEW CITY 20 WASHINGTON PARK | Partially Verified - Unverified - | - - - |
| 20-09-325-012-0000 20-16-221-041-0000 20-15-412-001-0000 | 614 W 54TH PL 5834 S STATE ST 601 E 61ST ST | Owned by City - Owned by City - Owned by City - | RS-3 C1-2 B2-1 | 20 NEW CITY 20 WASHINGTON PARK 20 WOODLAWN | Partially Verified - Unverified - Unverified - | - - - - |
| 20-09-325-012-0000 20-16-221-041-0000 | 614 W 54TH PL 5834 S STATE ST | Owned by City - Owned by City - | RS-3 C1-2 | 20 NEW CITY 20 WASHINGTON PARK | Partially Verified - Unverified - | - - - - - |
| 20-09-325-012-0000 20-16-221-041-0000 20-15-412-001-0000 20-15-117-019-0000 | 614 W 54TH PL 5834 S STATE ST 601 E 61ST ST 5720 S CALUMET AVE | Owned by City - Owned by City - Owned by City - Owned by City - | RS-3 C1-2 B2-1 RM-5 | 20 NEW CITY 20 WASHINGTON PARK 20 WOODLAWN 20 WASHINGTON PARK | Partially Verified - Unverified - Unverified - Unverified - | - - - - - |
| 20-09-325-012-0000 20-16-221-041-0000 20-15-412-001-0000 20-15-117-019-0000 20-16-102-057-0000 | 614 W 54TH PL 5834 5 STATE ST 601 E 61ST ST 5720 S CALUMET AVE 5530 S LOWE AVE | Owned by City - | RS-3 C1-2 B2-1 RM-5 RS-3 | 20 NEW CITY 20 WASHINGTON PARK 20 WOODLAWN 20 WASHINGTON PARK 20 ENGLEWOOD | Partially Verified - Unverified - Unverified - Unverified - Partially Verified - | - - - - - - - |
| 20-09-325-012-0000 20-16-221-041-0000 20-15-412-001-0000 20-15-117-019-0000 20-16-102-057-0000 20-08-401-036-0000 20-08-216-014-0000 20-08-216-014-0000 | 614 W S4TH PL 5834 S STATE ST 601 E 61ST ST 5720 S CALUMET AVE 5530 S LOWE AVE 5132 S ABERDEEN ST 5035 S ABERDEEN ST 854 W 52ND ST | Owned by City - | RS-3 C1-2 B2-1 RM-5 RS-3 RS-3 RS-3 | 20 NEW CITY 20 WASHINGTON PARK 20 WOODLAWN 20 WASHINGTON PARK 20 ENGLEWOOD 20 NEW CITY 20 NEW CITY 20 NEW CITY | Partially Verified - Unverified - Unverified - Unverified - Partially Verified - Unverified - Unverified - Unverified - | - - - - - - - - |
| 20-09-325-012-0000 20-16-221-041-0000 20-15-412-001-0000 20-15-117-019-0000 20-16-102-057-0000 20-08-216-014-0000 20-08-216-014-0000 20-08-407-018-0000 20-16-219-002-0000 | 614 W 54TH PL 5834 S 5TATE ST 601 E 615T ST 5720 S CALUMET AVE 5530 S LOWE AVE 5132 S ABERDEEN ST 5035 S ABERDEEN ST 5854 W 52ND ST 5741 S LA SALLE ST | Owned by City | RS-3 C1-2 B2-1 RM-5 RS-3 RS-3 RS-3 RS-3 | 20 NEW CITY 20 WASHINGTON PARK 20 WOODLAWN 20 WASHINGTON PARK 20 ENGLEWOOD 20 NEW CITY 20 NEW CITY 20 NEW CITY 20 NEW CITY 20 EWGLEWOOD | Partially Verified Unverified | - - - - - - - - - - - |
| 20-09-325-012-0000 20-16-221-041-0000 20-15-412-001-0000 20-15-117-019-0000 20-16-102-057-0000 20-08-401-036-0000 20-08-401-018-0000 20-08-407-018-0000 20-16-219-002-0000 20-08-309-002-0000 | 614 W S4TH PL 5834 S STATE ST 601 E 61ST ST 5720 S CALUMET AVE 5530 S LOWE AVE 5132 S ABERDEEN ST 5035 S ABERDEEN ST 584 W 52ND ST 5741 S LA SALLE ST 5116 S BISHOP ST | Owned by City - | RS-3 C1-2 B2-1 RM-5 RS-3 RS-3 RS-3 RS-3 RS-3 | 20 NEW CITY 20 WASHINGTON PARK 20 WOODLAWN 20 WASHINGTON PARK 20 ENGLEWOOD 20 NEW CITY 20 NEW CITY 20 NEW CITY 20 ENGLEWOOD 20 NEW CITY | Partially Verified Unverified - Unverified - Unverified - Partially Verified - Unverified - | - - - - - - - - - - - |
| 20-09-325-012-0000 20-16-221-041-0000 20-15-117-019-0000 20-15-117-019-0000 20-16-102-057-0000 20-08-216-014-0000 20-08-216-014-0000 20-08-209-0000 20-16-219-002-0000 20-08-302-027-0000 20-08-303-017-0000 | 614 W S4TH PL 5834 S STATE ST 601 E 61ST ST 5720 S CALUMET AVE 530 S LOWE AVE 5132 S ABERDEEN ST 5035 S ABERDEEN ST 584 W 52ND ST 5741 S LA SALLE ST 5116 S BISHOP ST 5129 S CARPENTER ST | Owned by City | RS-3 C1-2 B2-1 RM-5 RS-3 RS-3 RS-3 RS-3 RS-3 RS-3 | 20 NEW CITY 20 WASHINGTON PARK 20 WOODLAWN 20 WASHINGTON PARK 20 ENGLEWOOD 20 NEW CITY 20 NEW CITY 20 NEW CITY 20 ENGLEWOOD 20 NEW CITY 20 NEW CITY 20 NEW CITY 20 NEW CITY | Partially Verified Unverified Unverified Unverified Partially Verified Unverified | - - - - - - - - - - - |
| 20-09-325-012-0000 20-16-221-041-0000 20-15-117-019-0000 20-15-117-019-0000 20-16-102-057-0000 20-08-401-036-0000 20-08-216-014-0000 20-08-302-0020 20-08-302-027-0000 20-08-302-027-0000 20-08-403-017-0000 20-22-205-029-0000 | 614 W S4TH PL 5834 S STATE ST 601 E 61ST ST 5720 S CALUMET AVE 5530 S LOWE AVE 5132 S ABERDEEN ST 5035 S ABERDEEN ST 584 W 52ND ST 5741 S LA SALLE ST 5116 S BISHOP ST | Owned by City | RS-3 C1-2 B2-1 RM-5 RS-3 RS-3 RS-3 RS-3 RS-3 RS-3 RS-3 | 20 NEW CITY 20 WASHINGTON PARK 20 WOODLAWN 20 WASHINGTON PARK 20 ENGLEWOOD 20 NEW CITY 20 NEW CITY 20 NEW CITY 20 ENGLEWOOD 20 NEW CITY | Partially Verified Unverified - Unverified - Unverified - Partially Verified - Unverified - | |
| 20-09-325-012-0000 20-16-221-041-0000 20-15-412-001-0000 20-15-117-019-0000 20-16-102-057-0000 20-08-401-036-0000 20-08-401-018-0000 20-08-407-018-0000 20-08-407-018-0000 20-08-403-017-0000 20-08-403-017-0000 20-08-403-017-0000 20-08-409-018-0000 20-08-409-018-0000 | 614 W S4TH PL 5834 S STATE ST 601 E 61ST ST 5720 S CALUMET AVE 5530 S LOWE AVE 5132 S ABERDEEN ST 5035 S ABERDEEN ST 584 W 52ND ST 5741 S LA SALLE ST 5116 S BISHOP ST 5129 S CARPENTER ST 6330 S LANGLEY AVE 5204 S ABERDEEN ST | Owned by City | RS-3 C1-2 B2-1 RM-5 RS-3 RS-3 RS-3 RS-3 RS-3 RS-3 | 20 NEW CITY 20 WASHINGTON PARK 20 WOODLAWN 20 WASHINGTON PARK 20 ENGLEWOOD 20 NEW CITY 20 NEW CITY 20 NEW CITY 20 EWC LITY 20 EWC LITY 20 EWC LITY 20 NEW CITY 20 WOODLAWN 20 NEW CITY | Partially Verified Unverified Unverified Unverified Partially Verified Unverified | |
| 20-09-325-012-0000 20-16-221-041-0000 20-15-117-019-0000 20-15-117-019-0000 20-16-102-057-0000 20-08-401-036-0000 20-08-216-014-0000 20-08-302-0020 20-08-302-027-0000 20-08-302-027-0000 20-08-403-017-0000 20-22-205-029-0000 | 614 W S4TH PL 5834 S STATE ST 601 E 61ST ST 5720 S CALUMET AVE 5530 S LOWE AVE 5132 S ABERDEEN ST 5035 S ABERDEEN ST 5035 S ABERDEEN ST 5741 S LA SALLE ST 5116 S BISHOP ST 5129 S CARPENTER ST 6330 S LANGLEY AVE | Owned by City | RS-3 C1-2 B2-1 RM-5 RS-3 RS-3 RS-3 RS-3 RS-3 RS-3 RS-3 RS-3 | 20 NEW CITY 20 WASHINGTON PARK 20 WOODLAWN 20 WASHINGTON PARK 20 ENGLEWOOD 20 NEW CITY 20 NEW CITY 20 NEW CITY 20 EWGLEWOOD 20 NEW CITY 20 EWGLEWOOD 20 NEW CITY | Partially Verified Unverified Unverified Unverified Partially Verified Unverified | |
| 20-09-325-012-0000 20-16-221-041-0000 20-15-412-001-0000 20-15-117-019-0000 20-16-102-057-0000 20-08-401-036-0000 20-08-401-036-0000 20-08-407-018-0000 20-08-202-0000 20-08-202-0000 20-08-202-20000 20-08-202-205-0000 20-08-403-017-0000 20-22-205-029-0000 20-08-403-017-0000 20-08-403-017-0000 | 614 W S4TH PL 5834 S STATE ST 601 E 61ST ST 5720 S CALUMET AVE 530 S LOWE AVE 5132 S ABERDEEN ST 5035 S ABERDEEN ST 5035 S ABERDEEN ST 5741 S LA SALLE ST 5116 S BISHOP ST 5129 S CARPENTER ST 6330 S LANGLEY AVE 5204 S ABERDEEN ST | Owned by City | RS-3 C1-2 B2-1 RM-5 RS-3 RS-3 RS-3 RS-3 RS-3 RS-3 RS-3 RS-3 | 20 NEW CITY 20 WASHINGTON PARK 20 WOODLAWN 20 WASHINGTON PARK 20 ENGLEWOOD 20 NEW CITY 20 NEW CITY 20 NEW CITY 20 ENGLEWOOD 20 NEW CITY | Partially Verified Unverified Unverified Dunverified Unverified | |
| 20-09-325-012-0000 20-16-221-041-0000 20-15-412-001-0000 20-15-117-019-0000 20-16-102-057-0000 20-08-401-036-0000 20-08-401-036-0000 20-08-407-018-0000 20-08-403-012-0000 20-08-202-0000 20-08-202-0000 20-08-403-017-0000 20-22-05-029-0000 20-08-409-025-0000 20-08-409-017-0000 20-16-221-0010-0000 20-16-221-0010-0000 20-16-221-005-0000 20-09-308-028-0000 | 614 W S4TH PL 5834 S STATE ST 601 E 61ST ST 5720 S CALUMET AVE 5530 S LOWE AVE 5132 S ABERDEEN ST 5035 S ABERDEEN ST 5035 S ABERDEEN ST 5741 S LA SALLE ST 5116 S BISHOP ST 5129 S CARPENTER ST 6330 S LANGLEY AVE 5204 S ABERDEEN ST 834 W S1ST PL 5759 S PERRY AVE 5747 S LARAYETTE AVE 5222 S EMERALD AVE | Owned by City | RS-3 C1-2 B2-1 RM-5 RS-3 RS-3 RS-3 RS-3 RS-3 RS-3 RS-3 RS-3 | 20 NEW CITY 20 WASHINGTON PARK 20 WOODLAWN 20 WASHINGTON PARK 20 ENGLEWOOD 20 NEW CITY 20 WOODLAWN 20 NEW CITY 20 WASHINGTON PARK 20 NEW CITY | Partially Verified Unverified Partially Verified Partially Verified Unverified Unverifie | |
| 20-09-325-012-0000 20-16-221-041-0000 20-15-117-010-0000 20-15-117-019-0000 20-16-102-057-0000 20-08-401-036-0000 20-08-216-014-0000 20-08-216-014-0000 20-08-302-027-0000 20-08-302-027-0000 20-08-403-017-0000 20-08-409-025-0000 20-08-409-025-0000 20-16-221-005-0000 20-16-221-005-0000 20-08-428-041-0000 20-08-428-041-0000 | 614 W S4TH PL 5834 S STATE ST 601 E 61ST ST 5720 S CALUMET AVE 5530 S LOWE AVE 5132 S ABERDEEN ST 5035 S ABERDEEN ST 5045 S ABERDEEN ST 5741 S LA SALLE ST 5116 S BISHOP ST 5129 S CARPENTER ST 6330 S LANGLEY AVE 5204 S ABERDEEN ST 834 W S1ST PL 5759 S PERRY AVE 5747 S LAFAVETTE AVE 5222 S EMBRALD AVE 5406 S HALSTED ST | Owned by City | RS-3 C1-2 B2-1 RM-5 RS-3 RS-3 RS-3 RS-3 RS-3 RT-4 RS-3 RS-3 RS-3 RS-3 RS-3 RS-3 RS-3 RS-3 | 20 NEW CITY 20 WASHINGTON PARK 20 WOODLAWN 20 WASHINGTON PARK 20 ENGLEWOOD 20 NEW CITY 20 WOODLAWN 20 NEW CITY 20 NEW CITY 20 WASHINGTON PARK 20 WASHINGTON PARK 20 NEW CITY 20 NEW CITY 20 NEW CITY | Partially Verified Unverified Unverified Partially Verified Unverified Partially Verified Partially Verified Unverified | |
| 20-09-325-012-0000 20-16-221-041-0000 20-15-117-019-0000 20-15-117-019-0000 20-16-102-057-0000 20-08-401-036-0000 20-08-401-036-0000 20-08-407-018-0000 20-08-407-018-0000 20-08-403-017-0000 20-08-403-017-0000 20-08-403-017-0000 20-08-403-027-0000 20-08-403-027-0000 20-08-403-027-0000 20-08-403-027-0000 20-08-403-027-0000 20-16-221-005-0000 20-08-428-041-0000 20-08-428-041-0000 20-08-428-041-0000 | 614 W S4TH PL 5834 S 5TATE ST 601 E 61ST ST 5720 S CALUMET AVE 5530 S LOWE AVE 5132 S ABERDEEN ST 5035 S ABERDEEN ST 5041 S LOW ST 5741 S LA SALLE ST 5116 S BISHOP ST 5129 S CARPENTER ST 6330 S LANGLEY AVE 5204 S ABERDEEN ST 834 W S1ST PL 5759 S PERRY AVE 5747 S LAFAYETTE AVE 5222 S EMERALD AVE 5406 S HALSTED ST 1536 W 51ST ST | Owned by City | RS-3 C1-2 B2-1 RM-5 RS-3 RS-3 RS-3 RS-3 RS-3 RS-3 RS-3 RS-3 | 20 NEW CITY 20 WASHINGTON PARK 20 WOODLAWN 20 WASHINGTON PARK 20 ENGLEWOOD 20 NEW CITY 20 WOODLAWN 20 NEW CITY 20 NEW CITY 20 WASHINGTON PARK 20 WASHINGTON PARK 20 NEW CITY | Partially Verified Unverified | |
| 20-09-325-012-0000 20-16-221-041-0000 20-15-117-019-0000 20-15-117-019-0000 20-16-102-057-0000 20-08-401-036-0000 20-08-216-014-0000 20-08-216-014-0000 20-08-302-007-0000 20-08-302-027-0000 20-08-403-017-0000 20-08-403-017-0000 20-08-403-027-0000 20-16-220-011-0000 20-16-220-011-0000 20-16-221-005-0000 20-08-428-041-0000 20-08-428-041-0000 20-08-428-041-0000 20-08-428-041-0000 20-08-124-046-0000 20-08-000-030-0000 | 614 W S4TH PL 5834 S STATE ST 601 E 61ST ST 5720 S CALUMET AVE 5530 S LOWE AVE 5132 S ABERDEEN ST 5035 S ABERDEEN ST 5035 S ABERDEEN ST 5741 S LA SALLE ST 5116 S BISHOP ST 5129 S CARPENTER ST 6330 S LANGLEY AVE 5204 S ABERDEEN ST 834 W 51ST PL 5759 S PERRY AVE 5747 S LAFAYETTE AVE 5262 S EMERALD AVE 5406 S HALSTED ST 5136 W 51ST ST 5152 S MAY ST | Owned by City | RS-3 C1-2 B2-1 RM-5 RS-3 RS-3 RS-3 RS-3 RS-3 RS-3 RS-3 RS-3 | 20 NEW CITY 20 WASHINGTON PARK 20 WOODLAWN 20 WASHINGTON PARK 20 ENGLEWOOD 20 NEW CITY 20 WOODLAWN 20 NEW CITY | Partially Verified Unverified Unverified Partially Verified Unverified | |
| 20-09-325-012-0000 20-16-221-041-0000 20-15-117-010-0000 20-15-117-019-0000 20-15-117-019-0000 20-08-401-036-0000 20-08-216-014-0000 20-08-216-014-0000 20-08-302-027-0000 20-08-302-027-0000 20-08-403-017-0000 20-08-409-025-0000 20-08-409-025-0000 20-16-221-005-0000 20-16-221-005-0000 20-08-28-041-0000 20-08-124-046-0000 20-08-124-046-0000 20-08-124-046-0000 20-08-109-0000 | 614 W S4TH PL 5834 S STATE ST 601 E 61ST ST 5720 S CALUMET AVE 5530 S LOWE AVE 5132 S ABERDEEN ST 5035 S ABERDEEN ST 5741 S LA SALLE ST 5116 S BISHOP ST 5129 S CARPENTER ST 6330 S LANGLEY AVE 5204 S ABERDEEN ST 834 W S1ST PL 5759 S PERRY AVE 5747 S LAFAVETTE AVE 5222 S EMERALD AVE 5406 S HALSTED ST 1536 W 51ST ST 1536 W 51ST ST 1532 S MAY ST 4721 S ELIZABETH ST | Owned by City | RS-3 C1-2 B2-1 RM-5 RS-3 RS-3 RS-3 RS-3 RS-3 RT-4 RS-3 RS-3 RS-3 RS-3 RS-3 RS-3 RS-3 RS-3 | 20 NEW CITY 20 WASHINGTON PARK 20 WOODLAWN 20 WASHINGTON PARK 20 ENGLEWOOD 20 NEW CITY 20 WOODLAWN 20 NEW CITY 20 NEW CITY 20 WASHINGTON PARK 20 WASHINGTON PARK 20 WASHINGTON PARK 20 NEW CITY | Partially Verified Unverified Partially Verified Partially V | |
| 20-09-325-012-0000 20-16-221-041-0000 20-15-117-019-0000 20-15-117-019-0000 20-16-102-057-0000 20-08-401-036-0000 20-08-401-018-0000 20-08-407-018-0000 20-08-407-018-0000 20-08-403-017-0000 20-08-403-017-0000 20-08-403-017-0000 20-08-405-027-0000 20-08-405-027-0000 20-08-405-027-0000 20-08-408-027-0000 20-08-408-028-0000 20-08-409-028-0000 20-08-409-017-0000 20-08-409-017-0000 20-08-409-017-0000 20-08-409-017-0000 20-08-124-046-0000 20-08-400-039-00000 20-08-112-008-00000 20-08-117-0008-00000 | 614 W S4TH PL 5834 S 5TATE ST 601 E 61ST ST 5720 S CALUMET AVE 5530 S LOWE AVE 5132 S ABERDEEN ST 5035 S ABERDEEN ST 5035 S ABERDEEN ST 5741 S LA SALLE ST 5116 S BISHOP ST 5129 S CARPENTER ST 6330 S LANGLEY AVE 5204 S ABERDEEN ST 834 W 51ST PL 5759 S PERRY AVE 5747 S LAFAYETTE AVE 5222 S EMERALD AVE 5406 S HALSTED ST 1536 W 51ST ST 5152 S MAY ST 4721 S ELIZABETH ST 5015 S HALSTED ST | Owned by City | RS-3 C1-2 B2-1 RM-5 RS-3 RS-3 RS-3 RS-3 RS-3 RS-3 RS-3 RS-3 | 20 NEW CITY 20 WASHINGTON PARK 20 WOODLAWN 20 WASHINGTON PARK 20 ENGLEWOOD 20 NEW CITY 20 WOODLAWN 20 NEW CITY 20 NEW CITY 20 NEW CITY 20 WASHINGTON PARK 20 WASHINGTON PARK 20 NEW CITY | Partially Verified Unverified Unverified | |
| 20-09-325-012-0000 20-16-221-041-0000 20-15-117-010-0000 20-15-117-019-0000 20-15-117-019-0000 20-08-401-036-0000 20-08-216-014-0000 20-08-216-014-0000 20-08-302-027-0000 20-08-302-027-0000 20-08-403-017-0000 20-08-409-025-0000 20-08-409-025-0000 20-16-221-005-0000 20-16-221-005-0000 20-08-28-041-0000 20-08-124-046-0000 20-08-124-046-0000 20-08-124-046-0000 20-08-109-0000 | 614 W S4TH PL 5834 S STATE ST 601 E 61ST ST 5720 S CALUMET AVE 5530 S LOWE AVE 5132 S ABERDEEN ST 5035 S ABERDEEN ST 5741 S LA SALLE ST 5116 S BISHOP ST 5129 S CARPENTER ST 6330 S LANGLEY AVE 5204 S ABERDEEN ST 834 W S1ST PL 5759 S PERRY AVE 5747 S LAFAVETTE AVE 5222 S EMERALD AVE 5406 S HALSTED ST 1536 W 51ST ST 1536 W 51ST ST 1532 S MAY ST 4721 S ELIZABETH ST | Owned by City | RS-3 C1-2 B2-1 RM-5 RS-3 RS-3 RS-3 RS-3 RS-3 RT-4 RS-3 RS-3 RS-3 RS-3 RS-3 RS-3 RS-3 RS-3 | 20 NEW CITY 20 WASHINGTON PARK 20 WOODLAWN 20 WASHINGTON PARK 20 ENGLEWOOD 20 NEW CITY 20 WOODLAWN 20 NEW CITY 20 NEW CITY 20 WASHINGTON PARK 20 WASHINGTON PARK 20 WASHINGTON PARK 20 NEW CITY | Partially Verified Unverified Partially Verified Partially V | |
| 20-09-325-012-0000 20-16-221-041-0000 20-15-117-019-0000 20-15-117-019-0000 20-16-102-057-0000 20-08-401-036-0000 20-08-216-014-0000 20-08-216-014-0000 20-08-302-027-0000 20-08-302-027-0000 20-08-409-025-0000 20-08-409-025-0000 20-08-409-025-0000 20-16-220-011-0000 20-16-220-011-0000 20-16-220-01000 20-08-409-025-0000 20-08-409-025-0000 20-08-409-025-0000 20-08-409-025-0000 20-08-409-025-0000 20-08-409-025-0000 20-08-409-025-0000 20-08-409-035-0000 20-08-409-035-0000 20-08-107-017-0000 20-08-107-017-0000 20-09-309-046-0000 20-09-309-046-0000 | 614 W S4TH PL 5834 S STATE ST 601 E 61ST ST 5720 S CALUMET AVE 5530 S LOWE AVE 5132 S ABERDEEN ST 5035 S ABERDEEN ST 5035 S ABERDEEN ST 5741 S LA SALLE ST 5116 S RISHOP ST 5129 S CARPENTER ST 6330 S LANGLEY AVE 5204 S ABERDEEN ST 834 W S1ST ST 10579 S PERRY AVE 5747 S LAFAVETTE AVE 5205 S HALSTED ST 1536 W 51ST ST 1536 W 51ST ST 51512 S LARAGETH ST 5015 S HALSTED ST 5751 S ELIZABETH ST 5015 S HALSTED ST 5256 S UNION AVE | Owned by City | RS-3 C1-2 B2-1 RM-5 RS-3 RS-3 RS-3 RS-3 RS-3 RS-3 RS-3 RS-3 | 20 NEW CITY 20 WASHINGTON PARK 20 WOODLAWN 20 WASHINGTON PARK 20 ENGLEWOOD 20 NEW CITY 20 NEW CITY 20 NEW CITY 20 NEW CITY 20 ENGLEWOOD 20 NEW CITY 20 WOODLAWN 20 NEW CITY 20 WOODLAWN 20 NEW CITY 20 WASHINGTON PARK 20 WASHINGTON PARK 20 WASHINGTON PARK 20 NEW CITY | Partially Verified Unverified Unverified Partially Verified Unverified Partially Verified Unverified Partially Verified Partially Verified | |
| 20-09-325-012-0000 20-16-221-041-0000 20-15-117-019-0000 20-15-117-019-0000 20-16-102-057-0000 20-08-401-036-0000 20-08-216-014-0000 20-08-216-014-0000 20-08-302-027-0000 20-08-302-027-0000 20-08-409-025-0000 20-08-409-025-0000 20-16-220-010-0000 20-16-221-005-0000 20-16-221-005-0000 20-08-408-0000 20-08-408-0000 20-08-107-017-0000 20-08-107-017-0000 20-08-107-017-0000 20-09-308-0000 20-08-107-017-0000 20-09-308-0000 20-09-312-006-0000 20-09-312-006-0000 20-09-312-006-0000 20-09-312-006-0000 20-09-310-0000 20-09-316-0000 20-15-316-003-0000 20-15-316-003-0000 20-08-60-5011-0000 | 614 W S4TH PL 5834 S STATE ST 601 E 61ST ST 5720 S CALUMET AVE 5530 S LOWE AVE 5132 S ABERDEEN ST 5035 S ABERDEEN ST 5035 S ABERDEEN ST 5041 S LA SALLE ST 5116 S RISHOP ST 5116 S RISHOP ST 5129 S CARPENTER ST 6330 S LANGLEY AVE 5204 S ABERDEEN ST 834 W S1ST ST 125 S PERRY AVE 5747 S LAFAYETTE AVE 5222 S EMBRALD AVE 5406 S HALSTED ST 1536 W 51ST ST 5152 S MAY ST 4721 S EUZABETH ST 5015 S HALSTED ST 5256 S UNION AVE 23 E 59TH ST 313 E 61ST ST 313 E 61ST ST 313 E 61ST ST | Owned by City | RS-3 C1-2 B2-1 RM-5 RS-3 RS-3 RS-3 RS-3 RS-3 RS-3 RS-3 RS-3 | 20 NEW CITY 20 WASHINGTON PARK 20 WOODLAWN 20 WASHINGTON PARK 20 ENGLEWOOD 20 NEW CITY 20 WOODLAWN 20 NEW CITY 20 WOODLAWN 20 NEW CITY 20 WASHINGTON PARK 20 WASHINGTON PARK 20 WASHINGTON PARK 20 NEW CITY 20 NEM | Partially Verified Unverified Unverified Partially Verified Unverified Partially Verified Unverified | |
| 20-09-325-012-0000 20-16-221-041-0000 20-15-117-010-0000 20-15-117-019-0000 20-16-102-057-0000 20-08-401-036-0000 20-08-216-014-0000 20-08-302-027-0000 20-08-302-027-0000 20-08-403-017-0000 20-08-409-025-0000 20-08-409-025-0000 20-08-409-025-0000 20-16-221-005-0000 20-16-221-005-0000 20-08-124-046-0000 20-08-124-046-0000 20-08-121-008-0000 20-09-112-008-0000 20-09-112-008-0000 20-09-113-008-0000 20-15-116-003-0000 20-15-316-003-0000 20-08-405-027-0000 | 614 W S4TH PL 5834 S 5TATE ST 601 E 61ST ST 5720 S CALUMET AVE 5530 S LOWE AVE 5132 S ABENDEN ST 5035 S ABENDEN ST 5741 S LA SALLE ST 5116 S BISHOP ST 5129 S CARPENTER ST 6330 S LANGLEY AVE 5204 S ABENDEN ST 834 W 51ST PL 5759 S PERRY AVE 5747 S LAFAYETTE AVE 5222 S EMERALD AVE 5406 S HALSTED ST 1536 W 51ST ST 5152 S MAY ST 4721 S ELIZABETH ST 5015 S HALSTED ST 5256 S UNION AVE 236 E 59TH ST 313 E 61ST ST 5133 S CARPENTER ST | Owned by City | RS-3 C1-2 B2-1 RM-5 RS-3 RS-3 RS-3 RS-3 RS-3 RS-3 RS-3 RS-3 | 20 NEW CITY 20 WASHINGTON PARK 20 WOODLAWN 20 WASHINGTON PARK 20 ENGLEWOOD 20 NEW CITY 20 WASHINGTON PARK 20 WASHINGTON PARK 20 WASHINGTON PARK 20 WASHINGTON PARK 20 NEW CITY | Partially Verified Unverified Unv | |
| 20-09-325-012-0000 20-16-221-041-0000 20-15-117-019-0000 20-15-117-019-0000 20-16-102-057-0000 20-08-401-036-0000 20-08-401-036-0000 20-08-407-018-0000 20-08-407-018-0000 20-08-403-017-0000 20-08-403-017-0000 20-08-403-017-0000 20-08-405-027-0000 20-08-405-027-0000 20-08-405-027-0000 20-08-405-007-0000 20-08-405-007-0000 20-08-121-008-0000 20-08-121-008-0000 20-08-121-008-0000 20-08-121-008-0000 20-08-121-008-0000 20-08-131-008-0000 20-08-131-008-0000 20-08-131-008-0000 20-08-131-008-0000 20-15-316-003-0000 20-08-405-011-00000 20-08-405-011-00000 20-08-405-011-00000 20-08-405-011-00000 20-08-405-011-00000 20-08-405-011-00000 20-08-405-011-00000 20-08-405-011-00000 20-08-405-011-00000 20-08-405-011-00000 20-08-405-011-00000 20-08-405-011-00000 20-08-405-011-00000 20-08-405-011-00000 20-08-405-011-00000 | 614 W S4TH PL 5834 S 5TATE ST 601 E 61ST ST 5720 S CALUMET AVE 5530 S LOWE AVE 5132 S ABENDEEN ST 5035 S ABENDEEN ST 5035 S ABENDEEN ST 5741 S LA SALLE ST 5116 S BISHOP ST 5129 S CARPENTER ST 6330 S LANGLEY AVE 5204 S ABENDEEN ST 834 W 51ST PL 5759 S PERRY AVE 5747 S LAFAYETTE AVE 5222 E EMERALD AVE 5406 S HALSTED ST 1536 W 51ST ST 5152 S MAY ST 15152 S MAY ST 5152 S MAY ST 5153 S LA SALE ST 5131 E 61ST ST 5338 W 51ST ST 5131 E 61ST ST 5133 C ARPENTER ST 5133 S CARPENTER ST 5743 S LA SALLE ST | Owned by City | RS-3 C1-2 B2-1 RM-5 RS-3 RS-3 RS-3 RS-3 RS-3 RS-3 RS-3 RS-3 | 20 NEW CITY 20 WASHINGTON PARK 20 WOODLAWN 20 WASHINGTON PARK 20 ENGLEWOOD 20 NEW CITY 20 WOODLAWN 20 NEW CITY 20 WASHINGTON PARK 20 WASHINGTON PARK 20 WASHINGTON PARK 20 WASHINGTON PARK 20 NEW CITY | Partially Verified Unverified | |
| 20-09-325-012-0000 20-16-221-041-0000 20-15-117-019-0000 20-15-117-019-0000 20-16-102-057-0000 20-08-401-036-0000 20-08-216-014-0000 20-08-216-014-0000 20-08-302-027-0000 20-08-302-027-0000 20-08-409-012-0000 20-08-409-025-0000 20-08-409-025-0000 20-16-221-005-0000 20-16-221-005-0000 20-08-409-030-0000 20-08-124-046-0000 20-08-107-017-0000 20-08-107-017-0000 20-08-107-017-0000 20-09-308-0000 20-08-107-017-0000 20-09-308-0000 20-08-107-017-0000 20-09-308-0000 20-08-408-0000 20-08-408-0000 20-08-408-0000 20-15-119-038-0000 20-08-408-0000 20-08-408-0000 20-08-408-0000 20-08-408-0000 20-08-408-0000 20-08-408-0000 20-08-408-0011-0000 20-08-408-0011-0000 20-08-408-0011-0000 20-08-408-0011-0000 20-16-219-003-0000 20-16-119-003-0000 20-16-119-003-0000 20-16-119-003-0000 | 614 W S4TH PL 5834 S STATE ST 601 E 61ST ST 5720 S CALUMET AVE 5530 S LOWE AVE 5132 S ABERDEEN ST 5035 S ABERDEEN ST 5035 S ABERDEEN ST 5741 S LA SALLE ST 5116 S RISHOP ST 5129 S CARPENTER ST 516 S RISHOP ST 5129 S CARPENTER ST 6330 S LANGLEY AVE 5204 S ABERDEEN ST 834 W 51ST PL 5759 S PERRY AVE 5747 S LAFAVETTE AVE 5222 S EMBRALD AVE 5406 S HALSTED ST 1536 W 51ST ST 5152 S MAY ST 4721 S ELIZABETH ST 5015 S HALSTED ST 5256 S UNION AVE 23 E 59TH ST 5133 C CARPENTER ST 5133 S CARPENTER ST 5743 S LA SALLE ST 5743 S LA SALLE ST | Owned by City | RS-3 C1-2 B2-1 RM-5 RS-3 RS-3 RS-3 RS-3 RS-3 RS-3 RS-3 RS-3 | 20 NEW CITY 20 WASHINGTON PARK 20 WOODLAWN 20 WASHINGTON PARK 20 ENGLEWOOD 20 NEW CITY 20 WOODLAWN 20 NEW CITY 20 WOODLAWN 20 NEW CITY 20 WASHINGTON PARK 20 WASHINGTON PARK 20 WASHINGTON PARK 20 NEW CITY 20 NEW | Partially Verified Unverified Unverified Partially Verified Unverified Partially Verified Unverified | |
| 20-09-325-012-0000 20-16-221-041-0000 20-15-117-019-0000 20-15-117-019-0000 20-16-102-057-0000 20-08-401-036-0000 20-08-216-014-0000 20-08-216-014-0000 20-08-302-027-0000 20-08-302-027-0000 20-08-409-025-0000 20-08-409-025-0000 20-08-409-025-0000 20-16-221-005-0000 20-16-221-005-0000 20-08-124-046-0000 20-08-124-046-0000 20-08-119-038-0000 20-08-119-038-0000 20-08-119-038-0000 20-08-119-038-0000 20-08-119-038-0000 20-15-119-038-0000 20-15-119-038-0000 20-16-219-00000 20-08-403-027-0000 20-16-219-003-00000 20-08-403-027-0000 20-16-219-003-00000 20-16-219-003-00000 20-16-219-003-00000 20-16-219-003-00000 20-16-219-003-00000 20-16-219-003-00000 20-16-219-003-00000 20-16-219-003-00000 20-16-219-003-00000 20-16-219-003-00000 20-16-311-00000000 20-16-311-000000000 | 614 W S4TH PL 5834 S 5TATE 5T 601 E 61ST ST 5720 S CALUMET AVE 5530 S LOWE AVE 5132 S ABENDEN ST 5035 S ABENDEN ST 5741 S LA SALLE ST 5116 S BISHOP ST 5129 S CARPENTER ST 6330 S LANGLEY AVE 5204 S ABENDEN ST 834 W 51ST PL 5749 S PERRY AVE 5747 S LAFAYETTE AVE 5222 S EMERALD AVE 5406 S HALSTED ST 1536 W 51ST ST 5152 S MAY ST 4721 S ELIZABETH ST 5015 S HALSTED ST 5152 S MAY ST 4721 S ELIZABETH ST 5015 S HALSTED ST 5136 S CARPENTER ST 5733 S CARPENTER ST 5733 S LA SALLE ST | Owned by City | RS-3 C1-2 B2-1 RM-5 RS-3 RS-3 RS-3 RS-3 RS-3 RS-3 RS-3 RS-3 | 20 NEW CITY 20 WASHINGTON PARK 20 WOODLAWN 20 WASHINGTON PARK 20 ENGLEWOOD 20 NEW CITY 20 | Partially Verified Unverified Unverified Partially Verified Unverified Partially Verified Unverified | |
| 20-09-325-012-0000 20-16-221-041-0000 20-15-117-019-0000 20-15-117-019-0000 20-15-117-019-0000 20-16-102-057-00000 20-08-401-0136-0000 20-08-407-018-0000 20-08-407-018-0000 20-08-403-017-00000 20-08-403-017-00000 20-08-403-017-00000 20-08-403-017-00000 20-08-403-017-00000 20-08-403-017-00000 20-08-403-017-00000 20-08-403-017-00000 20-08-124-046-0000 20-08-124-046-0000 20-08-124-046-0000 20-08-103-018-018-018-018-018-018-018-018-018-018 | 614 W S4TH PL 5834 S 5TATE ST 601 E 61ST ST 5720 S CALUMET AVE 5530 S LOWE AVE 5132 S ABENDEEN ST 5035 S ABENDEEN ST 5035 S ABENDEEN ST 5741 S LA SALLE ST 5116 S BISHOP ST 5129 S CARPENTER ST 6330 S LANGLEY AVE 5204 S ABENDEEN ST 834 W S1ST PL 5759 S PERRY AVE 5747 S LAFAYETTE AVE 5222 E EMERALD AVE 5406 S HALSTED ST 1536 W 51ST ST 1536 W 51ST ST 5152 S MAY ST 4721 S ELIZABETH ST 5015 S HALSTED ST 5256 S UNION AVE 232 E 59TH ST 313 E 61ST ST 313 E 61ST ST 5133 S CARPENTER ST 5743 S LA SALLE ST 5743 S WABASH AVE 5203 S BISHOP ST 223 E 5STH PL | Owned by City | RS-3 C1-2 B2-1 RM-5 RS-3 RS-3 RS-3 RS-3 RS-3 RS-3 RS-3 RS-3 | 20 NEW CITY 20 WASHINGTON PARK 20 WOODLAWN 20 WASHINGTON PARK 20 ENGLEWOOD 20 NEW CITY 20 WASHINGTON PARK 20 WASHINGTON PARK 20 WASHINGTON PARK 20 WASHINGTON PARK 20 NEW CITY 20 REM CITY 20 REM CITY 20 NEW CITY | Partially Verified Unverified Unverified Partially Verified Unverified Partially Verified Unverified | |
| 20-09-325-012-0000 20-16-221-041-0000 20-15-117-019-0000 20-15-117-019-0000 20-16-102-057-0000 20-08-401-036-0000 20-08-216-014-0000 20-08-216-014-0000 20-08-302-027-0000 20-08-302-027-0000 20-08-403-017-0000 20-08-403-027-0000 20-16-221-005-0000 20-16-221-005-0000 20-16-221-005-0000 20-08-405-038-0405-03000 20-08-405-030-03000 20-08-107-017-0000 20-08-107-017-0000 20-08-107-017-0000 20-08-107-017-0000 20-08-408-0000 20-08-408-0000 20-08-408-0000 20-08-408-0000 20-08-408-0000 20-08-408-0000 20-15-119-038-0000 20-08-403-0000 20-08-403-0000 20-15-119-038-0000 20-08-403-0000 20-08-403-0000 20-08-403-0000 20-08-403-0000 20-08-311-00000 20-08-311-00000 20-08-311-00000 20-08-311-00000 20-08-311-000000 20-08-311-00000 20-08-311-00000 20-08-311-000000 20-08-311-00000 | 614 W S4TH PL 5834 S STATE ST 601 E 61ST ST 5720 S CALUMET AVE 5530 S LOWE AVE 5132 S ABERDEEN ST 5035 S ABERDEEN ST 5035 S ABERDEEN ST 5741 S LA SALLE ST 5116 S RISHOP ST 5129 S CARPENTER ST 516 S RISHOP ST 5129 S CARPENTER ST 6330 S LANGLEY AVE 5204 S ABERDEEN ST 834 W 51ST PL 5759 S PERRY AVE 5747 S LAFAVETTE AVE 5222 S EMBERALD AVE 5406 S HALSTED ST 1536 W 51ST ST 5152 S MAY ST 4721 S ELIZABETH ST 5015 S HALSTED ST 5256 S UNION AVE 23 E 59TH ST 5133 S CARPENTER ST 5743 S LA SALLE ST 5743 S LA SALLE ST 5743 S WABASH AVE 5203 S RISHOP ST 5223 E STH PL 853 W 51ST PL | Owned by City | RS-3 C1-2 B2-1 RM-5 RS-3 RS-3 RS-3 RS-3 RS-3 RS-3 RS-3 RS-3 | 20 NEW CITY 20 WASHINGTON PARK 20 WOODLAWN 20 WASHINGTON PARK 20 ENGLEWOOD 20 NEW CITY 20 WOODLAWN 20 NEW CITY 20 WOODLAWN 20 NEW CITY 20 WASHINGTON PARK 20 WASHINGTON PARK 20 WASHINGTON PARK 20 WEW CITY 20 NEW CITY 20 WASHINGTON PARK 20 NEW CITY | Partially Verified Unverified Unverified Partially Verified Unverified Partially Verified Unverified | |
| 20-09-325-012-0000 20-16-221-041-0000 20-15-117-019-0000 20-15-117-019-0000 20-15-117-019-0000 20-16-102-057-00000 20-08-401-0136-0000 20-08-407-018-0000 20-08-407-018-0000 20-08-403-017-00000 20-08-403-017-00000 20-08-403-017-00000 20-08-403-017-00000 20-08-403-017-00000 20-08-403-017-00000 20-08-403-017-00000 20-08-403-017-00000 20-08-124-046-0000 20-08-124-046-0000 20-08-124-046-0000 20-08-103-018-018-018-018-018-018-018-018-018-018 | 614 W S4TH PL 5834 S 5TATE ST 601 E 61ST ST 5720 S CALUMET AVE 5530 S LOWE AVE 5132 S ABENDEEN ST 5035 S ABENDEEN ST 5035 S ABENDEEN ST 5741 S LA SALLE ST 5116 S BISHOP ST 5129 S CARPENTER ST 6330 S LANGLEY AVE 5204 S ABENDEEN ST 834 W S1ST PL 5759 S PERRY AVE 5747 S LAFAYETTE AVE 5222 E EMERALD AVE 5406 S HALSTED ST 1536 W 51ST ST 1536 W 51ST ST 5152 S MAY ST 4721 S ELIZABETH ST 5015 S HALSTED ST 5256 S UNION AVE 232 E 59TH ST 313 E 61ST ST 313 E 61ST ST 5133 S CARPENTER ST 5743 S LA SALLE ST 5743 S WABASH AVE 5203 S BISHOP ST 223 E 5STH PL | Owned by City | RS-3 C1-2 B2-1 RM-5 RS-3 RS-3 RS-3 RS-3 RS-3 RS-3 RS-3 RS-3 | 20 NEW CITY 20 WASHINGTON PARK 20 WOODLAWN 20 WASHINGTON PARK 20 ENGLEWOOD 20 NEW CITY 20 WASHINGTON PARK 20 WASHINGTON PARK 20 WASHINGTON PARK 20 WASHINGTON PARK 20 NEW CITY 20 REM CITY 20 REM CITY 20 NEW CITY | Partially Verified Unverified Unverified Partially Verified Unverified Partially Verified Unverified | |
| 20-09-325-012-0000 20-16-221-041-0000 20-15-117-019-0000 20-15-117-019-0000 20-15-117-019-0000 20-16-102-057-0000 20-08-401-036-0000 20-08-216-014-0000 20-08-302-027-0000 20-08-302-027-0000 20-08-409-025-0000 20-08-409-025-0000 20-08-409-025-0000 20-08-409-025-0000 20-08-409-025-0000 20-08-409-025-0000 20-08-124-046-0000 20-08-124-046-0000 20-08-124-046-0000 20-09-309-046-0000 20-09-309-046-0000 20-15-119-038-0000 20-08-405-027-0000 20-15-119-038-0000 20-08-1316-003-0000 20-15-116-003-0000 20-15-116-003-0000 20-15-116-003-0000 20-15-116-003-0000 20-15-116-003-0000 20-15-116-003-0000 20-15-116-003-0000 20-15-116-003-0000 20-15-116-003-0000 20-15-116-003-0000 20-15-116-003-0000 20-15-116-003-0000 20-15-105-010-0000 20-15-105-010-0000 20-16-219-003-0000 20-16-219-003-0000 20-16-219-003-0000 | 614 W S4TH PL 5834 S 5TATE 5T 601 E 61ST ST 5720 S CALUMET AVE 5530 S LOWE AVE 5132 S ABENDEN ST 5035 S ABENDEN ST 5741 S LA SALLE ST 5116 S BISHOP ST 5129 S CARPENTER ST 6330 S LANGLEY AVE 5204 S ABENDEN ST 834 W 51ST PL 5759 S PERRY AVE 5747 S LAFAYETTE AVE 5222 S EMERALD AVE 5406 S HALSTED ST 1536 W 51ST ST 1536 W 51ST ST 5152 S MAY ST 4721 S ELIZABETH ST 5015 S HALSTED ST 5256 S UNION AVE 232 E 59TH ST 313 E 61ST ST 5133 C CARPENTER ST 5743 S LA SALLE ST 5743 S LA SALLE ST 5743 S LA SALLE ST 5733 S LA SALLE ST 5733 S LA SALLE ST 5735 S LA SHOP ST 5228 E 5STH PL 5853 W 51ST PL 5757 S LA SALLE ST | Owned by City | RS-3 C1-2 B2-1 RM-5 RS-3 RS-3 RS-3 RS-3 RS-3 RS-3 RS-3 RS-3 | 20 NEW CITY 20 WASHINGTON PARK 20 WOODLAWN 20 WASHINGTON PARK 20 ENGLEWOOD 20 NEW CITY 20 WASHINGTON PARK 20 WASHINGTON PARK 20 WASHINGTON PARK 20 WASHINGTON PARK 20 NEW CITY 20 REW CITY 20 NEW CITY | Partially Verified Unverified Unverified Partially Verified Unverified Partially Verified Unverified | |
| 20-09-325-012-0000 20-16-221-041-0000 20-15-117-019-0000 20-15-117-019-0000 20-16-102-057-0000 20-08-401-036-0000 20-08-216-014-0000 20-08-216-014-0000 20-08-302-027-0000 20-08-302-027-0000 20-08-302-027-0000 20-08-409-025-0000 20-08-409-025-0000 20-16-220-011-0000 20-16-220-011-0000 20-16-220-011-0000 20-08-405-027-0000 20-08-405-027-0000 20-08-405-0000 20-08-405-0000 20-08-405-0000 20-08-405-0000 20-08-405-0000 20-08-405-0000 20-08-405-0000 20-08-405-0000 20-08-405-0000 20-08-405-0000 20-08-405-0000 20-08-405-0000 20-08-405-0000 20-08-405-0000 20-08-405-0000 20-08-405-0000 20-08-405-0000 20-08-405-0000 20-08-407-002-0000 20-08-407-002-0000 20-08-407-002-0000 20-08-407-002-0000 20-08-407-002-0000 20-08-407-002-0000 20-08-407-002-0000 20-08-407-002-0000 20-08-407-002-0000 20-08-407-002-0000 20-08-407-002-0000 | 614 W 54TH PL 5834 S 5TATE ST 601 E 61ST ST 5720 S CALUMET AVE 5530 S LOWE AVE 5132 S ABERDEEN ST 5035 S ABERDEEN ST 5035 S ABERDEEN ST 5741 S LA SALLE ST 5116 S BISHOP ST 5129 S CARPENTER ST 6330 S LANGLEY AVE 5204 S ABERDEEN ST 834 W 51ST PL 5759 S PERRY AVE 524 S ABERDEEN ST 834 W 51ST PL 5759 S PERRY AVE 5747 S LAFAVETTE AVE 5222 S EMERALD AVE 5406 S HALSTED ST 1536 W 51ST ST 15136 W 51ST ST 5153 S CARPENTER ST 5256 S UNION AVE 23 E 59TH ST 313 E 61ST ST 833 W 51ST ST 5133 S CARPENTER ST 5713 S WABASH AVE 5203 S BISHOP ST 5223 E STH PL 853 W 51ST T 19 853 W 51ST T 5133 S CARPENTER ST 5733 S WABASH AVE 5203 S BISHOP ST 5223 E STH PL 853 W 51ST PL 8557 S LA SALLE ST 57575 S LA SALLE ST | Owned by City | RS-3 C1-2 B2-1 RM-5 RS-3 RS-3 RS-3 RS-3 RS-3 RS-3 RS-3 RS-3 | 20 NEW CITY 20 WASHINGTON PARK 20 WOODLAWN 20 WASHINGTON PARK 20 ENGLEWOOD 20 NEW CITY 20 WASHINGTON PARK 20 WASHINGTON PARK 20 WASHINGTON PARK 20 NEW CITY 20 NEW | Partially Verified Unverified Unverified Partially Verified Unverified Partially Verified Unverified | |
| 20-09-325-012-0000 20-16-221-041-0000 20-15-117-019-0000 20-15-117-019-0000 20-16-102-057-0000 20-08-401-036-0000 20-08-216-014-0000 20-08-216-014-0000 20-08-302-027-0000 20-08-302-027-0000 20-08-302-027-0000 20-08-409-025-0000 20-08-409-025-0000 20-16-220-011-0000 20-16-220-011-0000 20-16-220-011-0000 20-08-405-027-0000 20-08-405-027-0000 20-08-405-0000 20-08-405-0000 20-08-107-017-0000 20-08-107-017-0000 20-08-405-0000 20-08-405-0000 20-08-405-0000 20-08-405-011-0000 20-08-405-011-0000 20-08-405-011-0000 20-08-405-011-0000 20-08-405-011-0000 20-08-405-011-0000 20-08-405-011-0000 20-08-405-011-0000 20-08-405-011-0000 20-08-405-011-0000 20-08-405-011-0000 20-08-405-011-0000 20-08-405-011-0000 20-08-405-011-0000 20-08-405-010-0000 20-16-219-005-0000 20-16-219-005-0000 20-16-219-008-0000 20-08-409-031-0000 20-08-409-031-0000 20-08-409-031-0000 20-08-409-031-0000 20-08-420-026-0000 20-08-409-031-0000 20-08-420-026-0000 20-08-309-016-0000 | 614 W S4TH PL 5834 S STATE ST 601 E 61ST ST 5720 S CALUMET AVE 5530 S LOWE AVE 5132 S ABERDEEN ST 5035 S ABERDEEN ST 5035 S ABERDEEN ST 554 W S2ND ST 5741 S LA SALLE ST 5116 S RISHOP ST 5129 S CARPENTER ST 6330 S LANGLEY AVE 5204 S ABERDEEN ST 834 W S1ST PL 5759 S PERRY AVE 5747 S LAFAVETTE AVE 5222 S EMBRALD AVE 5406 S HALSTED ST 1536 W 51ST ST 15136 W 51ST ST 5153 S WAST 4721 S ELIZABETH ST 5015 S HALSTED ST 1536 S UNION AVE 23 E 5971H ST 313 E 61ST ST 833 W 51ST ST 5133 S CARPENTER ST 5743 S LA SALLE ST 5713 S WABASH AVE 5203 S BISHOP ST 223 E STSTH PL 853 W 51ST PL 5757 S LA SALLE ST 5757 S LA SALLE ST 5220 S ABERDEEN ST 834 W S3RD PL 10 W 597H ST 5200 S EMBRAD AVE | Owned by City | RS-3 C1-2 B2-1 RM-5 RS-3 RS-3 RS-3 RS-3 RS-3 RS-3 RS-3 RS-3 | 20 NEW CITY 20 WASHINGTON PARK 20 WOODLAWN 20 WASHINGTON PARK 20 ENGLEWOOD 20 NEW CITY 20 WOODLAWN 20 NEW CITY 20 WOODLAWN 20 NEW CITY 20 WOODLAWN 20 NEW CITY 20 WASHINGTON PARK 20 WASHINGTON PARK 20 WASHINGTON PARK 20 NEW CITY 20 ENGLEWOOD 20 WASHINGTON PARK 20 NEW CITY 20 ENGLEWOOD 20 NEW CITY 20 WASHINGTON PARK 20 NEW CITY 20 NEW CITY 20 NEW CITY 20 WASHINGTON PARK 20 NEW CITY | Partially Verified Unverified Unverified Partially Verified Unverified Partially Verified Unverified Partially Verified Partially Verified Partially Verified | |
| 20-09-325-012-0000 20-16-221-041-0000 20-15-117-010-0000 20-15-117-019-0000 20-15-117-019-0000 20-08-401-036-0000 20-08-216-014-0000 20-08-216-014-0000 20-08-302-027-0000 20-08-302-027-0000 20-08-403-017-0000 20-08-409-025-0000 20-08-409-025-0000 20-16-221-005-0000 20-16-221-005-0000 20-08-405-0000 20-08-405-0000 20-08-405-0000 20-08-405-0000 20-08-405-0000 20-08-405-0000 20-08-405-0000 20-08-405-0000 20-08-405-0000 20-08-405-0000 20-08-405-0000 20-08-405-0000 20-08-405-0000 20-08-405-0000 20-08-405-0000 20-08-405-0000 20-15-119-038-0000 20-08-405-0000 20-08-405-0000 20-16-219-003-0000 20-16-219-003-0000 20-16-219-003-0000 20-08-405-0000 20-08-405-0000 20-08-405-0000 20-08-405-0000 20-16-219-008-0000 20-16-219-008-0000 20-16-219-008-0000 20-08-409-031-0000 20-08-409-031-0000 20-08-409-031-0000 20-08-409-031-0000 20-08-409-031-0000 20-08-409-031-0000 20-08-409-031-0000 20-16-211-0000 | 614 W S4TH PL 5834 S STATE ST 601 E 61ST ST 5720 S CALUMET AVE 5530 S LOWE AVE 5132 S ABERDEEN ST 5035 S ABERDEEN ST 5035 S ABERDEEN ST 5145 S ABERDEEN ST 516 S BISHOP ST 5119 S CARPENTER ST 6330 S LANGLEY AVE 5204 S ABERDEEN ST 834 W S1ST PL 5759 S PERRY AVE 5747 S LAFAVETTE AVE 5222 S EMBRALD AVE 5406 S HALSTED ST 1536 W 51ST ST 5152 S MAY ST 4721 S ELIZABETH ST 5015 S HALSTED ST 5256 S UNION AVE 23 E 59TH ST 313 E 61ST ST 5133 S CARPENTER ST 5743 S LA SALLE ST 5731 S WABASH AVE 5203 S BISHOP ST 223 E 55TH PL 8537 W 51ST PL 5757 S LA SALLE ST 5220 S ABERDEEN ST 833 W 51ST PL 5757 S LA SALLE ST 5220 S ABERDEEN ST 834 W 53RD PL 10 W 59TH ST 5200 S EMERALD AVE 6066 S STATE ST | Owned by City | RS-3 C1-2 B2-1 RM-5 RS-3 RS-3 RS-3 RS-3 RS-3 RS-3 RS-3 RS-3 | 20 NEW CITY 20 WASHINGTON PARK 20 WOODLAWN 20 WASHINGTON PARK 20 ENGLEWOOD 20 NEW CITY 20 WOODLAWN 20 NEW CITY 20 WASHINGTON PARK 20 WASHINGTON PARK 20 WASHINGTON PARK 20 NEW CITY 20 WASHINGTON PARK 20 WESHINGTON PARK 20 NEW CITY 20 WASHINGTON PARK 20 NEW CITY 20 NEW CI | Partially Verified Unverified Partially Verified | |
| 20-09-325-012-0000 20-16-221-041-0000 20-15-117-019-0000 20-15-117-019-0000 20-16-102-057-0000 20-08-401-036-0000 20-08-216-014-0000 20-08-216-014-0000 20-08-302-027-0000 20-08-302-027-0000 20-08-302-027-0000 20-08-409-025-0000 20-08-409-025-0000 20-16-220-011-0000 20-16-220-011-0000 20-16-220-011-0000 20-08-405-027-0000 20-08-405-027-0000 20-08-405-0000 20-08-405-0000 20-08-107-017-0000 20-08-107-017-0000 20-08-405-0000 20-08-405-0000 20-08-405-0000 20-08-405-011-0000 20-08-405-011-0000 20-08-405-011-0000 20-08-405-011-0000 20-08-405-011-0000 20-08-405-011-0000 20-08-405-011-0000 20-08-405-011-0000 20-08-405-011-0000 20-08-405-011-0000 20-08-405-011-0000 20-08-405-011-0000 20-08-405-011-0000 20-08-405-011-0000 20-08-405-010-0000 20-16-219-005-0000 20-16-219-005-0000 20-16-219-008-0000 20-08-409-031-0000 20-08-409-031-0000 20-08-409-031-0000 20-08-409-031-0000 20-08-420-026-0000 20-08-409-031-0000 20-08-420-026-0000 20-08-309-016-0000 | 614 W S4TH PL 5834 S STATE ST 601 E 61ST ST 5720 S CALUMET AVE 5530 S LOWE AVE 5132 S ABERDEEN ST 5035 S ABERDEEN ST 5035 S ABERDEEN ST 554 W S2ND ST 5741 S LA SALLE ST 5116 S RISHOP ST 5129 S CARPENTER ST 6330 S LANGLEY AVE 5204 S ABERDEEN ST 834 W S1ST PL 5759 S PERRY AVE 5747 S LAFAVETTE AVE 5222 S EMBRALD AVE 5406 S HALSTED ST 1536 W 51ST ST 15136 W 51ST ST 5153 S WAST 4721 S ELIZABETH ST 5015 S HALSTED ST 1536 S UNION AVE 23 E 5971H ST 313 E 61ST ST 833 W 51ST ST 5133 S CARPENTER ST 5743 S LA SALLE ST 5713 S WABASH AVE 5203 S BISHOP ST 223 E STSTH PL 853 W 51ST PL 5757 S LA SALLE ST 5757 S LA SALLE ST 5220 S ABERDEEN ST 834 W S3RD PL 10 W 597H ST 5200 S EMBRAD AVE | Owned by City | RS-3 C1-2 B2-1 RM-5 RS-3 RS-3 RS-3 RS-3 RS-3 RS-3 RS-3 RS-3 | 20 NEW CITY 20 WASHINGTON PARK 20 WOODLAWN 20 WASHINGTON PARK 20 ENGLEWOOD 20 NEW CITY 20 WOODLAWN 20 NEW CITY 20 WOODLAWN 20 NEW CITY 20 WOODLAWN 20 NEW CITY 20 WASHINGTON PARK 20 WASHINGTON PARK 20 WASHINGTON PARK 20 NEW CITY 20 ENGLEWOOD 20 WASHINGTON PARK 20 NEW CITY 20 ENGLEWOOD 20 NEW CITY 20 WASHINGTON PARK 20 NEW CITY 20 NEW CITY 20 NEW CITY 20 WASHINGTON PARK 20 NEW CITY | Partially Verified Unverified Unverified Partially Verified Unverified Partially Verified Unverified Partially Verified Partially Verified Partially Verified | |

| 20-08-307-018-0000 | 5137 S ELIZABETH ST | Owned by City - | RT-4 | 20 NEW CITY | Partially Verified | |
|--------------------|-----------------------|-----------------|--------------|-----------------------|--------------------|-------------|
| 20-08-311-001-0000 | 5201 S BISHOP ST | Owned by City - | RS-3 | 20 NEW CITY | Unverified | |
| 20-09-316-016-0000 | 5341 S HALSTED ST | Owned by City - | C1-2 | 20 NEW CITY | Unverified | - |
| 20-16-219-018-0000 | 5811 S LA SALLE ST | Owned by City - | RS-3 | 20 ENGLEWOOD | Unverified | - |
| 20-08-420-009-0000 | 833 W 53RD ST | Owned by City - | RS-3 | 20 NEW CITY | Unverified | |
| 20-17-207-015-0000 | 5526 S HALSTED ST | Owned by City - | B3-2 | 20 ENGLEWOOD | Partially Verified | - |
| 20-09-316-008-0000 | 5321 S HALSTED ST | Owned by City - | C1-2 | 20 NEW CITY | Unverified | - |
| 20-09-308-036-0000 | 5242 S EMERALD AVE | Owned by City - | RS-3 | 20 NEW CITY | Unverified | _ |
| 20-17-423-060-0000 | 805 W 63RD ST | Owned by City - | C1-2 | 20 ENGLEWOOD | Unverified | _ |
| 20-16-100-035-0000 | 5657 S HALSTED ST | Owned by City - | C1-2 | 20 ENGLEWOOD | Unverified | |
| 20-08-427-032-0000 | 922 W 54TH PL | Owned by City - | RS-3 | 20 NEW CITY | Unverified | |
| | | | RS-3 | | | - |
| 20-16-219-027-0000 | 5831 S LA SALLE ST | Owned by City | | 20 ENGLEWOOD | Unverified | - |
| 20-16-219-032-0000 | 5847 S LA SALLE ST | Owned by City - | RS-3 | 20 ENGLEWOOD | Unverified | - |
| 20-08-310-010-0000 | 5225 S LAFLIN ST | Owned by City - | RS-3 | 20 NEW CITY | Unverified | - |
| 20-08-404-041-0000 | 916 W 51ST PL | Owned by City - | RS-3 | 20 NEW CITY | Partially Verified | - |
| 20-08-404-021-0000 | 909 W 51ST ST | Owned by City - | RT-4 | 20 NEW CITY | Unverified | - |
| 20-15-310-026-0000 | 6036 S CALUMET AVE | Owned by City - | RM-5 | 20 WASHINGTON PARK | Unverified | - |
| 20-08-415-045-0000 | 5356 S MAY ST | Owned by City - | RS-3 | 20 NEW CITY | Unverified | - |
| 20-08-313-025-0000 | 5302 S LAFLIN ST | Owned by City - | RS-3 | 20 NEW CITY | Partially Verified | - |
| 20-08-303-029-0000 | 5120 S LOOMIS BLVD | Owned by City - | RT-4 | 20 NEW CITY | Unverified | - |
| 20-16-406-037-0000 | 5932 S STATE ST | Owned by City - | C1-2 | 20 WASHINGTON PARK | Unverified | _ |
| 20-08-314-014-0000 | 5335 S LAFLIN ST | Owned by City - | RS-3 | 20 NEW CITY | Unverified | _ |
| 20-09-329-008-0000 | 637 W 54TH PL | Owned by City - | RS-3 | 20 NEW CITY | Unverified | |
| 20-17-214-032-0000 | 5656 S GREEN ST | Owned by City - | RS-3 | 20 ENGLEWOOD | Partially Verified | |
| 20-08-313-043-0000 | 5348 S LAFLIN ST | | RS-3 | 20 NEW CITY | Unverified | |
| | | Owned by City - | | | | - |
| 20-16-121-006-0000 | 5811 S EMERALD AVE | Owned by City - | RS-3 | 20 ENGLEWOOD | Partially Verified | - |
| 20-15-123-014-0000 | 5816 S CALUMET AVE | Owned by City - | RM-5 | 20 WASHINGTON PARK | Partially Verified | - |
| 20-22-223-017-0000 | 6545 S EVANS AVE | Owned by City - | RT-4 | 20 WOODLAWN | Partially Verified | - |
| 20-09-300-042-0000 | 5152 S EMERALD AVE | Owned by City - | RS-3 | 20 NEW CITY | Partially Verified | - |
| 20-08-404-024-0000 | 901 W 51ST ST | Owned by City - | RT-4 | 20 NEW CITY | Unverified | - |
| 20-08-214-040-0000 | 5044 S MAY ST | Owned by City - | RS-3 | 20 NEW CITY | Unverified | - |
| 20-08-405-008-0000 | 841 W 51ST ST | Owned by City - | RS-3 | 20 NEW CITY | Unverified | |
| 20-08-404-018-0000 | 915 W 51ST ST | Owned by City - | RT-4 | 20 NEW CITY | Unverified | - |
| 20-15-303-036-0000 | 5952 S PRAIRIE AVE | Owned by City - | RM-5 | 20 WASHINGTON PARK | Unverified | _ |
| 20-15-117-006-0000 | 5727 S PRAIRIE AVE | Owned by City - | RM-5 | 20 WASHINGTON PARK | Partially Verified | |
| 20-08-127-008-0000 | 5019 S BISHOP ST | Owned by City - | RT-4 | 20 NEW CITY | Unverified | |
| | | | RT-4 | | | - |
| 20-15-306-019-0000 | 6000 S WABASH AVE | Owned by City - | | 20 WASHINGTON PARK | Unverified | - |
| 20-16-100-072-0000 | 5648 S EMERALD AVE | Owned by City - | RS-3 | 20 ENGLEWOOD | Partially Verified | - |
| 20-16-219-053-0000 | 5826 S PERRY AVE | Owned by City - | M1-1 | 20 WASHINGTON PARK | Partially Verified | - |
| 20-08-215-031-0000 | 5020 S ABERDEEN ST | Owned by City - | RS-3 | 20 NEW CITY | Partially Verified | - |
| 20-16-101-052-0000 | 5600 S UNION AVE | Owned by City - | RS-3 | 20 ENGLEWOOD | Unverified | - |
| 20-07-230-037-0000 | 5046 S ASHLAND AVE | Owned by City - | B3-2 | 20 NEW CITY | Unverified | - |
| 20-09-329-016-0000 | 619 W 54TH PL | Owned by City - | RS-3 | 20 NEW CITY | Unverified | |
| 20-08-217-017-0000 | 5043 S CARPENTER ST | Owned by City - | RS-3 | 20 NEW CITY | Unverified | - |
| 20-16-100-012-0000 | 5537 S HALSTED ST | Owned by City - | B3-2 | 20 ENGLEWOOD | Partially Verified | - |
| 20-08-406-034-0000 | 926 W 52ND ST | Owned by City - | RS-3 | 20 NEW CITY | Unverified | _ |
| 20-08-216-041-0000 | 1046 W 51ST ST | Owned by City - | B3-2 | 20 NEW CITY | Unverified | |
| 20-15-304-029-0000 | 5928 S CALUMET AVE | Owned by City - | RM-5 | 20 WASHINGTON PARK | Partially Verified | |
| 20-15-113-009-0000 | 5717 S STATE ST | Owned by City - | B1-2 | 20 WASHINGTON PARK | Unverified | |
| | | | | | | |
| 20-15-301-009-0000 | 5940 S STATE ST | Owned by City | C1-2 | 20 WASHINGTON PARK | Partially Verified | - |
| 20-08-407-023-0000 | 842 W 52ND ST | Owned by City - | RS-3 | 20 NEW CITY | Unverified | - |
| 20-08-214-036-0000 | 5032 S MAY ST | Owned by City - | RS-3 | 20 NEW CITY | Unverified | - |
| 20-08-416-016-0000 | 5341 S MAY ST | Owned by City - | RS-3 | 20 NEW CITY | Unverified | - |
| 20-15-312-039-0000 | 6246 S WABASH AVE | Owned by City - | C1-2 | 20 WASHINGTON PARK | Partially Verified | - |
| 20-16-100-014-0000 | 5541 S HALSTED ST | Owned by City - | B3-2 | 20 ENGLEWOOD | Partially Verified | - |
| 20-08-221-019-0000 | 858 W 51ST ST | Owned by City - | C1-2 | 20 NEW CITY | Partially Verified | |
| 20-08-422-012-0000 | 841 W 53RD PL | Owned by City - | RS-3 | 20 NEW CITY | Unverified | - |
| 20-08-408-029-0000 | 5212 S MAY ST | Owned by City - | RS-3 | 20 NEW CITY | Unverified | _ |
| 20-08-422-021-0000 | 819 W 53RD PL | Owned by City - | RS-3 | 20 NEW CITY | Unverified | _ |
| 20-08-418-024-0000 | 5300 S MORGAN ST | Owned by City - | RS-3 | 20 NEW CITY | Unverified | |
| 20-16-102-060-0000 | 5542 S LOWE AVE | Owned by City - | RS-3 | 20 ENGLEWOOD | Unverified | |
| 20-16-218-046-0000 | 5822 S LA SALLE ST | Owned by City - | RS-3 | 20 ENGLEWOOD | Partially Verified | |
| | | | RS-2 | | Verified | 2/2/2008 |
| 25-04-124-052-0000 | 9010 S UNION AVE | Owned by City - | | 21 AUBURN GRESHAM | | 2/2/2008 - |
| 25-05-220-016-0000 | 8957 S CARPENTER ST | Owned by City - | RS-2 | 21 WASHINGTON HEIGHTS | Verified | 8/12/2009 - |
| 25-09-206-032-0000 | 9522 S LAFAYETTE AVE | Owned by City - | RS-3 | 21 ROSELAND | Verified | 6/13/2002 - |
| 20-33-117-004-0000 | 719 W 81ST ST | Owned by City - | RS-3 | 21 AUBURN GRESHAM | Unverified | - |
| 20-33-117-018-0000 | 8121 S EMERALD AVE | Owned by City - | RS-3 | 21 AUBURN GRESHAM | Unverified | - |
| 20-32-330-026-0000 | 8634 S RACINE AVE | Owned by City - | B3-1 | 21 AUBURN GRESHAM | Unverified | - |
| 20-33-308-008-0000 | 8516 S GIVINS CT | Owned by City - | RS-3 | 21 AUBURN GRESHAM | Unverified | |
| 20-32-430-022-0000 | 849 W 86TH ST | Owned by City - | RS-3 | 21 AUBURN GRESHAM | Unverified | |
| 20-32-107-030-0000 | 7942 S RACINE AVE | Owned by City - | B3-1 | 21 AUBURN GRESHAM | Unverified | |
| 25-04-412-018-0000 | 9442 S LA SALLE ST | Owned by City - | RS-2 | 21 ROSELAND | Verified | 6/24/2008 - |
| 25-05-120-008-0000 | 8939 S LOOMIS ST | Owned by City - | RT-3.5 | 21 WASHINGTON HEIGHTS | Unverified | - |
| 25-05-409-013-0000 | 9242 S VINCENNES AVE | Owned by City - | C1-1 | 21 WASHINGTON HEIGHTS | Unverified | |
| 25-06-207-068-0000 | 8868 S WINCHESTER AVE | Owned by City - | RS-2 | 21 AUBURN GRESHAM | Unverified | _ |
| 25-04-412-003-0000 | 9409 S WENTWORTH AVE | Owned by City - | RS-3 | 21 ROSELAND | Unverified | - |
| 25-05-111-025-0000 | 8818 S LOOMIS ST | Owned by City - | RS-3 | 21 AUBURN GRESHAM | Unverified | - |
| 25-05-111-025-0000 | 446 W 95TH PL | | RS-3 RS-2 | 21 WASHINGTON HEIGHTS | Unverified | _ |
| | | Owned by City - | | | | - |
| 25-05-112-033-0000 | 1335 W 89TH ST | Owned by City Y | RS-3 | 21 WASHINGTON HEIGHTS | Partially Verified | - |
| 25-04-206-051-0000 | 8836 S YALE AVE | Owned by City - | RS-2 | 21 ROSELAND | Partially Verified | 11/9/1966 - |
| 20-32-412-042-0000 | 8456 S SANGAMON ST | Owned by City - | RS-3 | 21 AUBURN GRESHAM | Verified | 7/31/1992 - |
| 20-33-117-013-0000 | 661 W 81ST ST | Owned by City - | RS-3 | 21 AUBURN GRESHAM | Unverified | - |
| 20-33-309-008-0000 | 8519 S GIVINS CT | Owned by City - | RS-3 | 21 AUBURN GRESHAM | Unverified | - |
| 20-32-418-025-0000 | 8508 S CARPENTER ST | Owned by City - | RS-3 | 21 AUBURN GRESHAM | Unverified | - |
| 20-32-430-025-0000 | 8680 S VINCENNES AVE | Owned by City - | M1-2 | 21 AUBURN GRESHAM | Unverified | |
| 25-05-225-032-0000 | 8920 S HALSTED ST | Owned by City - | RS-2 | 21 AUBURN GRESHAM | Unverified | |
| 25-05-409-014-0000 | 9246 S VINCENNES AVE | Owned by City - | C1-1 | 21 WASHINGTON HEIGHTS | Unverified | |
| 25-04-408-028-0000 | 9313 S WENTWORTH AVE | Owned by City - | RS-3 | 21 ROSELAND | Unverified | - |
| 25-09-201-004-0000 | 315 W 95TH ST | Owned by City - | B3-1 | 21 ROSELAND | Unverified | - |
| 25-09-206-015-0000 | 9523 S PERRY AVE | Owned by City - | RS-3 | 21 ROSELAND | Unverified | - |
| | | | | | | 3/20/1973 - |
| 20-33-121-048-0000 | 8143 S NORMAL AVE | Owned by City - | M1-1 | 21 CHATHAM | Partially Verified | |
| 20-32-107-037-0000 | 7946 S RACINE AVE | Owned by City - | B3-1 | 21 AUBURN GRESHAM | Partially Verified | - |
| 20-17-427-015-0000 | 9637 S CARPENTER ST | Owned by City - | RS-2 | 21 WASHINGTON HEIGHTS | Unverified | - |
| 20-33-117-015-0000 | 657 W 81ST ST | Owned by City - | RS-3 | 21 AUBURN GRESHAM | Unverified | - |
| 20-33-117-026-0000 | 700 W 81ST PL | Owned by City - | RS-3 | 21 AUBURN GRESHAM | Unverified | - |
| 20-33-121-018-0000 | 443 W 81ST ST | Owned by City - | B3-1 | 21 CHATHAM | Unverified | |
| 20-32-330-025-0000 | 8630 S RACINE AVE | Owned by City - | B3-1 | 21 AUBURN GRESHAM | Unverified | - |
| 20-33-309-025-0000 | 8428 S GILBERT CT | Owned by City - | RS-3 | 21 AUBURN GRESHAM | Unverified | - |
| 20-32-414-008-0000 | 8433 S PEORIA ST | Owned by City - | RS-3 | 21 AUBURN GRESHAM | Unverified | |
| 20-32-428-038-0000 | 8635 S MORGAN ST | Owned by City - | RS-3 | 21 AUBURN GRESHAM | Verified | 12/7/2001 - |
| 20-32-430-023-0000 | 8676 S VINCENNES AVE | Owned by City - | M1-2 | 21 AUBURN GRESHAM | Unverified | - |
| | | | | | | |

| 20-33-314-008-0000 | 8645 S VINCENNES AVE | Owned by City - | M1-1 | 21 AUBURN GRESHAM | Unverified | - |
|------------------------------------------|----------------------------------------------|------------------------------------|------------------|------------------------------------------------|--------------------------|--------------|
| 20-33-110-060-0000 | 8013 S UNION AVE | Owned by City - | RS-3 | 21 AUBURN GRESHAM | Unverified | |
| 20-33-117-002-0000 | 723 W 81ST ST | Owned by City - | RS-3 | 21 AUBURN GRESHAM | Unverified | |
| 25-05-120-006-0000 | 8929 S LOOMIS ST | Owned by City - | RT-3.5 | 21 WASHINGTON HEIGHTS | Unverified | - |
| 25-05-120-007-0000 25-05-120-009-0000 | 8935 S LOOMIS ST 8945 S LOOMIS ST | Owned by City - | RT-3.5 RT-3.5 | 21 WASHINGTON HEIGHTS 21 WASHINGTON HEIGHTS | Unverified Unverified | |
| 25-04-408-030-0000 | 9354 S LA SALLE ST | Owned by City - Owned by City - | RS-2 | 21 ROSELAND | Unverified | |
| 25-09-204-024-0000 | 9530 S LA SALLE ST | Owned by City - | RS-2 | 21 ROSELAND | Unverified | |
| 25-04-412-024-0000 | 158 W 95TH ST | Owned by City - | B1-1 | 21 ROSELAND | Partially Verified | 9/2/1970 - |
| 20-33-121-012-0000 | 8117 S NORMAL AVE | Owned by City - | RS-3 | 21 CHATHAM | Unverified | - |
| 20-32-215-019-0000 | 8002 S HALSTED ST | Owned by City - | B1-2 | 21 AUBURN GRESHAM | Unverified | |
| 20-33-311-012-0000 | 648 W 86TH ST | Owned by City - | RS-2 | 21 AUBURN GRESHAM | Unverified | - |
| 20-33-314-007-0000 | 8647 S VINCENNES AVE | Owned by City - | M1-1 | 21 AUBURN GRESHAM | Unverified | - |
| 20-32-107-029-0000 | 7932 S RACINE AVE | Owned by City - | B3-1 | 21 AUBURN GRESHAM | Unverified | |
| 25-05-409-011-0000 | 9236 S VINCENNES AVE | Owned by City - | C1-1 | 21 WASHINGTON HEIGHTS | Unverified | |
| 25-04-410-039-0000 | 9351 S PERRY AVE | Owned by City - | RS-2 | 21 ROSELAND | Unverified | |
| 25-05-111-033-0000 | 8852 S LOOMIS ST | Owned by City - | RT-3.5 | 21 AUBURN GRESHAM | Unverified | - |
| 25-09-202-041-0000 | 9546 S YALE AVE | Owned by City - | RS-2 | 21 ROSELAND | Unverified | 40/20/2004 |
| 20-32-430-026-0000 20-17-329-010-0000 | 8682 S VINCENNES AVE 8123 S LOOMIS BLVD | Owned by City - Owned by City - | M1-2 RS-3 | 21 AUBURN GRESHAM 21 AUBURN GRESHAM | Verified Unverified | 10/28/2004 - |
| 20-33-117-014-0000 | 659 W 81ST ST | Owned by City - Owned by City - | RS-3 | 21 AUBURN GRESHAM | Unverified | |
| 20-32-215-022-0000 | 8010 S HALSTED ST | Owned by City - | B1-2 | 21 AUBURN GRESHAM | Unverified | |
| 20-33-122-025-0000 | 8208 S EMERALD AVE | Owned by City - | RS-3 | 21 AUBURN GRESHAM | Unverified | |
| 20-33-308-007-0000 | 8500 S GIVINS CT | Owned by City - | RS-3 | 21 AUBURN GRESHAM | Unverified | - |
| 20-33-309-040-0000 | 8604 S VINCENNES AVE | Owned by City - | M1-2 | 21 AUBURN GRESHAM | Unverified | - |
| 20-32-415-038-0000 | 8446 S HALSTED ST | Owned by City - | C1-2 | 21 AUBURN GRESHAM | Unverified | |
| 25-05-212-030-0000 | 8830 S MORGAN ST | Owned by City - | RS-2 | 21 AUBURN GRESHAM | Verified | 9/30/1997 - |
| 25-05-409-012-0000 | 9240 S VINCENNES AVE | Owned by City - | C1-1 | 21 WASHINGTON HEIGHTS | Unverified | |
| 25-08-216-005-0000 | 9773 S RACINE AVE | Owned by City - | RS-3 | 21 WASHINGTON HEIGHTS | Unverified | - |
| 25-04-405-023-0000 | 9218 S PERRY AVE | Owned by City - | RS-2 | 21 ROSELAND | Unverified | |
| 25-04-413-023-0000 25-09-205-024-0000 | 9425 S LA SALLE ST 9528 S PERRY AVE | Owned by City - Owned by City - | RS-2 RS-3 | 21 ROSELAND 21 ROSELAND | Unverified Unverified | |
| 20-32-323-002-0000 | 8607 S ASHLAND AVE | Owned by City - | B1-1 | 21 AUBURN GRESHAM | Verified | 4/30/1999 - |
| 20-32-323-002-0000 | 662 W 81ST PL | Owned by City - | RS-3 | 21 AUBURN GRESHAM | Unverified | |
| 20-33-121-009-0000 | 459 W 81ST ST | Owned by City - | RS-3 | 21 CHATHAM | Unverified | _ |
| 20-33-309-013-0000 | 8529 S GIVINS CT | Owned by City - | RS-3 | 21 AUBURN GRESHAM | Unverified | |
| 20-32-430-027-0000 | 8684 S VINCENNES AVE | Owned by City - | M1-2 | 21 AUBURN GRESHAM | Unverified | - |
| 20-32-430-040-0000 | 8694 S VINCENNES AVE | Owned by City - | B3-1 | 21 AUBURN GRESHAM | Unverified | - |
| 20-32-107-033-0000 | 7950 S RACINE AVE | Owned by City - | B3-1 | 21 AUBURN GRESHAM | Unverified | - |
| 20-32-114-036-0000 | 8058 S ELIZABETH ST | Owned by City - | RS-3 | 21 AUBURN GRESHAM | Unverified | |
| 20-33-109-028-0000 | 720 W 81ST ST | Owned by City - | RS-3 | 21 AUBURN GRESHAM | Unverified | |
| 25-04-405-022-0000 | 9214 S PERRY AVE | Owned by City - | RS-2 | 21 ROSELAND | Unverified | |
| 25-04-409-016-0000 | 9334 S PERRY AVE | Owned by City - | RS-2 | 21 ROSELAND | Unverified | - |
| 25-05-111-034-0000 | 8854 S LOOMIS ST | Owned by City - | RT-3.5 | 21 AUBURN GRESHAM | Unverified | - |
| 25-09-201-010-0000 | 9515 S HARVARD AVE | Owned by City - | RS-2 | 21 ROSELAND | Unverified | |
| 25-05-204-012-0000 20-33-121-017-0000 | 8739 S MORGAN ST 8104 S VINCENNES AVE | Owned by City - Owned by City - | RS-2 B3-1 | 21 AUBURN GRESHAM 21 CHATHAM | Unverified Unverified | - |
| 20-33-121-017-0000 | 8012 S HALSTED ST | Owned by City - | B1-2 | 21 AUBURN GRESHAM | Unverified | |
| 20-32-403-002-0000 | 8303 S CARPENTER ST | Owned by City - | RS-3 | 21 AUBURN GRESHAM | Unverified | - |
| 20-33-306-016-0000 | 8352 S KERFOOT AVE | Owned by City - | RS-3 | 21 AUBURN GRESHAM | Unverified | - |
| 20-32-430-028-0000 | 8688 S VINCENNES AVE | Owned by City - | M1-2 | 21 AUBURN GRESHAM | Unverified | = = |
| 20-32-430-039-0000 | 8690 S VINCENNES AVE | Owned by City - | M1-2 | 21 AUBURN GRESHAM | Unverified | |
| 25-05-225-033-0000 | 8924 S HALSTED ST | Owned by City - | RS-2 | 21 AUBURN GRESHAM | Unverified | |
| 25-05-232-016-0000 | 9045 S GREEN ST | Owned by City - | M1-1 | 21 AUBURN GRESHAM | Unverified | |
| 25-05-232-017-0000 | 9057 S GREEN ST | Owned by City - | M1-1 | 21 AUBURN GRESHAM | Unverified | |
| 25-04-108-025-0000 | 8838 S EMERALD AVE | Owned by City - | RS-2 | 21 AUBURN GRESHAM | Unverified | - |
| 25-08-200-005-0000 | 1149 W 95TH ST | Owned by City - | B3-1 | 21 WASHINGTON HEIGHTS | Unverified | - |
| 25-05-111-032-0000 20-33-300-015-0000 | 8848 S LOOMIS ST 729 W 83RD ST | Owned by City - Owned by City - | RS-3 M1-2 | 21 AUBURN GRESHAM 21 AUBURN GRESHAM | Unverified Verified | 4/23/2002 - |
| 25-04-412-017-0000 | 9434 S LA SALLE ST | Owned by City - | RS-3 | 21 ROSELAND | Verified | 3/13/2003 - |
| 20-33-300-016-0000 | 8401 S HALSTED ST | Owned by City - | M1-2 | 21 AUBURN GRESHAM | Verified | 1/12/2001 - |
| 20-32-215-018-0000 | 8000 S HALSTED ST | Owned by City - | B1-2 | 21 AUBURN GRESHAM | Unverified | - |
| 20-33-309-042-0000 | 8600 S VINCENNES AVE | Owned by City - | M1-2 | 21 AUBURN GRESHAM | Unverified | |
| 20-32-430-024-0000 | 8678 S VINCENNES AVE | Owned by City - | M1-2 | 21 AUBURN GRESHAM | Unverified | - |
| 20-32-126-019-0000 | 1435 W 82ND ST | Owned by City - | RS-3 | 21 AUBURN GRESHAM | Unverified | |
| 20-33-108-027-0000 | 8044 S EMERALD AVE | Owned by City - | RS-3 | 21 AUBURN GRESHAM | Unverified | - |
| 20-33-117-003-0000 | 721 W 81ST ST | Owned by City - | RS-3 | 21 AUBURN GRESHAM | Unverified | - |
| 25-05-208-019-0000 | 8749 S GENOA AVE | Owned by City - | RS-2 RS-2 | 21 AUBURN GRESHAM | Unverified | |
| 25-06-211-048-0000 25-04-100-024-0000 | 8842 S PAULINA ST 8751 S EMERALD AVE | Owned by City - Owned by City - | RS-2 | 21 AUBURN GRESHAM 21 AUBURN GRESHAM | Unverified Unverified | |
| 25-04-202-001-0000 | 8731 S HARVARD AVE | Owned by City - | RS-2 | 21 ROSELAND | Unverified | |
| 25-04-408-020-0000 | 9334 S LA SALLE ST | Owned by City - | RS-2 | 21 ROSELAND | Unverified | - |
| 25-04-412-010-0000 | 9445 S WENTWORTH AVE | Owned by City - | RS-3 | 21 ROSELAND | Unverified | - |
| 25-09-115-029-0000 | 9640 S EGGLESTON AVE | Owned by City - | RS-2 | 21 WASHINGTON HEIGHTS | Unverified | - |
| 20-33-121-036-0000 | 8146 S VINCENNES AVE | Owned by City - | RS-3 | 21 CHATHAM | Unverified | - |
| 20-31-423-029-0000 | 1956 W 87TH ST | Owned by City - | B1-1 | 21 AUBURN GRESHAM | Partially Verified | |
| 25-06-211-039-0000 | 1710 W 89TH ST | Owned by City - | RS-2 | 21 AUBURN GRESHAM | Unverified | - |
| 20-33-314-015-0000 | 8612 S EMERALD AVE | Owned by City - | M1-1 | 21 AUBURN GRESHAM | Partially Verified | |
| 20-32-230-022-0000 20-33-121-028-0000 | 8212 S HALSTED ST 8139 S NORMAL AVE | Owned by City - Owned by City - | B1-1 RS-3 | 21 AUBURN GRESHAM 21 CHATHAM | Unverified Unverified | |
| 20-33-121-028-0000 | 8442 S HALSTED ST | Owned by City - | C1-2 | 21 AUBURN GRESHAM | Unverified | |
| 20-32-407-033-0000 | 8340 S HALSTED ST | Owned by City - | B1-1 | 21 AUBURN GRESHAM | Unverified | _ |
| 20-33-121-011-0000 | 8115 S NORMAL AVE | Owned by City - | RS-3 | 21 CHATHAM | Unverified | |
| 25-05-227-012-0000 | 9033 S MAY ST | Owned by City - | RS-2 | 21 WASHINGTON HEIGHTS | Partially Verified | - |
| 20-32-323-001-0000 | 1551 W 86TH ST | Owned by City - | B1-1 | 21 AUBURN GRESHAM | Partially Verified | - |
| 20-33-116-015-0000 | 8139 S HALSTED ST | Owned by City - | C1-2 | 21 AUBURN GRESHAM | Unverified | - |
| 20-32-415-040-0000 | 8450 S HALSTED ST | Owned by City - | C1-2 | 21 AUBURN GRESHAM | Unverified | - |
| 20-33-120-006-0000 | 513 W 81ST ST | Owned by City - | RS-3 | 21 CHATHAM | Partially Verified | - |
| 20-33-300-013-0000 20-33-309-041-0000 | 8335 S HALSTED ST 8602 S VINCENNES AVE | Owned by City - Owned by City - | M1-2 M1-2 | 21 AUBURN GRESHAM 21 AUBURN GRESHAM | Unverified Unverified | - |
| 20-33-121-051-0000 | 501 W 81ST PL | Owned by City - | RS-3 | 21 CHATHAM | Unverified | - |
| 25-05-120-024-0000 | 8959 S LOOMIS ST | Owned by City - | RT-3.5 | 21 WASHINGTON HEIGHTS | Unverified | - |
| 20-32-230-021-0000 | 8228 S HALSTED ST | Owned by City - | B1-1 | 21 AUBURN GRESHAM | Unverified | - |
| 25-04-206-024-0000 | 8861 S PRINCETON AVE | Owned by City - | RS-2 | 21 ROSELAND | Unverified | - |
| 20-33-314-006-0000 | 8651 S VINCENNES AVE | Owned by City - | M1-1 | 21 AUBURN GRESHAM | Unverified | - |
| 20-32-420-032-0000 | 8532 S SANGAMON ST | Owned by City - | RS-3 | 21 AUBURN GRESHAM | Partially Verified | - |
| 20-33-108-014-0000 | 8055 S HALSTED ST | Owned by City - | B1-2 | 21 AUBURN GRESHAM | Unverified | - |
| 20-32-426-020-0000 | 8616 S CARPENTER ST | Owned by City - | RS-3 | 21 AUBURN GRESHAM | Partially Verified | - |
| 25-05-200-010-0000 | 8721 S RACINE AVE | Owned by City - | RS-3 | 21 AUBURN GRESHAM | Partially Verified | - |
| 20-33-121-049-0000 20-33-306-039-0000 | 8144 S VINCENNES AVE 8474 S VINCENNES AVE | Owned by City - Owned by City - | RS-3 M1-2 | 21 CHATHAM 21 AUBURN GRESHAM | Unverified Unverified | - |
| 20 33 300 033 0000 | S., T. S VINCENNES AVE | Switca by City - | IVI1-2 | 22 AUDUMN UNESTIAM | Juvernieu | - |
| | | | | | | |

| 20-33-300-011-0000 | 8331 S HALSTED ST | Owned by City | - | M1-2 | 21 AUBURN GRESHAM | Unverified | - | - |
|------------------------------------------|----------------------------------------------------|--------------------------------|---|--------------|--------------------------------------------|--------------------------|---|--------------|
| 20-32-420-031-0000 | 8530 S SANGAMON ST | Owned by City | - | RS-3 | 21 AUBURN GRESHAM | Partially Verified | - | - |
| 20-32-415-039-0000 | 8448 S HALSTED ST | Owned by City | - | C1-2 | 21 AUBURN GRESHAM | Unverified | - | - |
| 25-05-232-019-0000 | 9063 S GREEN ST | Owned by City | - | M1-1 | 21 AUBURN GRESHAM | Unverified | - | - |
| 20-32-215-020-0000 | 8006 S HALSTED ST | Owned by City | - | B1-2 B1-2 | 21 AUBURN GRESHAM | Unverified Unverified | - | - |
| 20-33-108-013-0000 25-09-123-027-0000 | 8053 S HALSTED ST 9738 S EGGLESTON AVE | Owned by City Owned by City | - | RS-2 | 21 AUBURN GRESHAM 21 WASHINGTON HEIGHTS | Unverified | _ | - |
| 20-32-215-021-0000 | 8008 S HALSTED ST | Owned by City | _ | B1-2 | 21 AUBURN GRESHAM | Unverified | _ | _ |
| 25-04-206-023-0000 | 8859 S PRINCETON AVE | Owned by City | _ | RS-2 | 21 ROSELAND | Unverified | _ | _ |
| 25-05-232-020-0000 | 9065 S GREEN ST | Owned by City | _ | M1-1 | 21 AUBURN GRESHAM | Unverified | _ | _ |
| 25-04-408-021-0000 | 9342 S LA SALLE ST | Owned by City | - | RS-2 | 21 ROSELAND | Partially Verified | - | - |
| 20-33-306-025-0000 | 8378 S KERFOOT AVE | Owned by City | - | RS-3 | 21 AUBURN GRESHAM | Partially Verified | - | - |
| 20-33-120-005-0000 | 509 W 81ST ST | Owned by City | - | RS-3 | 21 CHATHAM | Partially Verified | - | - |
| 20-33-120-008-0000 | 515 W 81ST ST | Owned by City | - | RS-3 | 21 CHATHAM | Partially Verified | - | - |
| 20-33-308-026-0000 | 8622 S VINCENNES AVE | Owned by City | - | M1-2 | 21 AUBURN GRESHAM | Unverified | - | - |
| 25-05-119-028-0000 | 8902 S LOOMIS ST | Owned by City | - | B2-1.5 | 21 WASHINGTON HEIGHTS | Partially Verified | - | - |
| 20-31-423-030-0000 | 1954 W 87TH ST | Owned by City | - | B1-1 | 21 AUBURN GRESHAM | Partially Verified | - | - |
| 20-33-300-012-0000 | 8333 S HALSTED ST | Owned by City | - | M1-2 | 21 AUBURN GRESHAM | Unverified | - | - |
| 25-04-209-012-0000 | 104 W 91ST ST | Owned by City | - | M1-1 | 21 ROSELAND | Partially Verified | - | - |
| 25-08-103-022-0000 | 9605 S BISHOP ST | Owned by City | - | RS-2 | 21 WASHINGTON HEIGHTS | Unverified | - | - |
| 25-04-208-008-0000 | 8930 S HOLLAND RD | Owned by City Owned by City | - | M1-2 | 21 ROSELAND | Unverified Unverified | - | - |
| 20-31-231-029-0000 25-05-232-018-0000 | 8230 S ASHLAND AVE 9059 S GREEN ST | Owned by City | - | B1-1 M1-1 | 21 AUBURN GRESHAM 21 AUBURN GRESHAM | Unverified | _ | |
| 20-33-116-014-0000 | 8137 S HALSTED ST | Owned by City | - | C1-2 | 21 AUBURN GRESHAM | Unverified | - | |
| 16-26-102-021-0000 | 2241 S SPRINGFIELD AVE | Owned by City | _ | RT-4 | 22 SOUTH LAWNDALE | Unverified | _ | _ |
| 19-03-300-001-0000 | 4301 S CICERO AVE | Owned by City | _ | B3-1 | 22 GARFIELD RIDGE | Unverified | _ | _ |
| 16-27-401-002-0000 | 4343 W 26TH ST | Owned by City | - | B3-1 | 22 SOUTH LAWNDALE | Verified | | 7/12/1979 - |
| 16-27-204-032-0000 | 2216 S KEDVALE AVE | Owned by City | - | RS-3 | 22 NORTH LAWNDALE | Verified | | 11/14/1997 - |
| 16-27-202-008-0000 | 2217 S KOLIN AVE | Owned by City | - | B3-2 | 22 NORTH LAWNDALE | Unverified | - | - |
| 16-27-202-023-0000 | 2255 S KOLIN AVE | Owned by City | - | RT-4 | 22 NORTH LAWNDALE | Unverified | - | - |
| 19-03-300-002-0000 | 4313 S CICERO AVE | Owned by City | - | B3-1 | 22 GARFIELD RIDGE | Unverified | - | - |
| 19-03-300-003-0000 | 4325 S CICERO AVE | Owned by City | - | B3-1 | 22 GARFIELD RIDGE | Partially Verified | - | - |
| 19-04-431-026-0000 | 4620 S CICERO AVE | Owned by City | - | B3-2 | 22 GARFIELD RIDGE | Verified | | 9/30/1987 - |
| 16-26-102-010-0000 | 3837 W CERMAK RD | Owned by City | - | C1-2 | 22 SOUTH LAWNDALE | Unverified | - | - |
| 16-27-201-040-0000 | 2214 S KOLIN AVE | Owned by City | - | B3-2 | 22 NORTH LAWNDALE | Unverified | - | |
| 19-04-431-025-0000 | 4618 S CICERO AVE | Owned by City | - | B3-2 | 22 GARFIELD RIDGE | Verified | | 9/30/1987 - |
| 16-26-102-031-0000 | 2303 S SPRINGFIELD AVE | Owned by City | - | RT-4 | 22 SOUTH LAWNDALE | Unverified | - | - |
| 16-26-210-011-0000 | 3435 W 23RD ST | Owned by City | - | RT-4 | 22 SOUTH LAWNDALE | Unverified | - | - |
| 16-26-204-007-0000 | 3337 W CERMAK RD | Owned by City | - | C1-2 | 22 SOUTH LAWNDALE | Unverified | - | - |
| 16-27-201-041-0000 16-26-102-009-0000 | 2216 S KOLIN AVE 3839 W CERMAK RD | Owned by City Owned by City | - | RS-3 RT-4 | 22 NORTH LAWNDALE 22 SOUTH LAWNDALE | Unverified Unverified | - | - |
| 16-26-201-004-0000 | 2217 S DRAKE AVE | Owned by City | | C1-2 | 22 SOUTH LAWNDALE | Unverified | | |
| 16-27-202-014-0000 | 2233 S KOLIN AVE | Owned by City | _ | RS-3 | 22 NORTH LAWNDALE | Unverified | _ | _ |
| 16-27-202-022-0000 | 2251 S KOLIN AVE | Owned by City | _ | RS-3 | 22 NORTH LAWNDALE | Verified | | 3/27/1991 - |
| 16-27-401-001-0000 | 4345 W 26TH ST | Owned by City | _ | B3-1 | 22 SOUTH LAWNDALE | Verified | | 7/12/1979 - |
| 19-03-300-004-0000 | 4337 S CICERO AVE | Owned by City | - | B3-1 | 22 GARFIELD RIDGE | Partially Verified | - | |
| 16-27-203-056-0000 | 4230 W OGDEN AVE | Owned by City | - | C1-2 | 22 NORTH LAWNDALE | Unverified | - | - |
| 16-27-426-029-0000 | 3024 S TRIPP AVE | Owned by City | - | RS-3 | 22 SOUTH LAWNDALE | Unverified | - | - |
| 16-27-203-054-0000 | 4236 W OGDEN AVE | Owned by City | - | C1-2 | 22 NORTH LAWNDALE | Unverified | - | - |
| 16-27-203-057-0000 | 4228 W OGDEN AVE | Owned by City | - | C1-2 | 22 NORTH LAWNDALE | Unverified | - | - |
| 16-27-202-010-0000 | 2223 S KOLIN AVE | Owned by City | - | RS-3 | 22 NORTH LAWNDALE | Unverified | - | - |
| 19-04-421-025-0000 | 4520 S LAMON AVE | Owned by City | - | RS-2 | 22 GARFIELD RIDGE | Unverified | - | - |
| 16-27-203-055-0000 | 4232 W OGDEN AVE | Owned by City | - | C1-2 | 22 NORTH LAWNDALE | Unverified | - | - |
| 16-27-202-009-0000 | 2221 S KOLIN AVE | Owned by City | - | RS-3 | 22 NORTH LAWNDALE | Unverified | - | - |
| 16-27-203-058-0000 | 4226 W OGDEN AVE | Owned by City | - | C1-2 | 22 NORTH LAWNDALE | Unverified | - | - |
| 19-08-428-011-0000 | 5931 S ARCHER AVE | Owned by City | - | M1-1 | 23 GARFIELD RIDGE 23 GARFIELD RIDGE | Unverified Unverified | - | - |
| 19-08-428-061-0000 19-10-408-041-0000 | 5915 S ARCHER AVE 4017 W 51ST ST | Owned by City Owned by City | - | B3-1 M1-1 | 23 GARFIELD RIDGE 23 ARCHER HEIGHTS | Unverified | - | - |
| 19-17-213-029-0000 | 5640 W 57TH ST | Owned by City | - | RS-2 | 23 GARFIELD RIDGE | Unverified | - | - |
| 19-17-213-030-0000 | 5644 W 57TH ST | Owned by City | _ | RS-2 | 23 GARFIELD RIDGE | Unverified | _ | - |
| 19-17-214-002-0000 | 5651 W 56TH ST | Owned by City | _ | RS-2 | 23 GARFIELD RIDGE | Unverified | _ | _ |
| 16-23-226-017-0000 | 1547 S HOMAN AVE | Owned by City | - | RT-4 | 24 NORTH LAWNDALE | Unverified | - | - |
| 16-24-105-023-0000 | 3132 W 15TH PL | Owned by City | - | RM-5 | 24 NORTH LAWNDALE | Unverified | - | - |
| 16-24-103-026-0000 | 1326 S ALBANY AVE | Owned by City | - | RM-5 | 24 NORTH LAWNDALE | Partially Verified | | 12/28/1999 - |
| 16-22-225-026-0000 | 1524 S TRIPP AVE | Owned by City | - | RT-4 | 24 NORTH LAWNDALE | Unverified | - | - |
| 16-22-228-011-0000 | 1531 S KEDVALE AVE | Owned by City | - | RT-4 | 24 NORTH LAWNDALE | Unverified | - | - |
| 16-22-219-007-0000 | 1417 S KEELER AVE | Owned by City | - | RT-4 | 24 NORTH LAWNDALE | Unverified | - | - |
| 16-14-426-005-0000 | 3545 W GRENSHAW ST | Owned by City | - | RT-4 | 24 NORTH LAWNDALE | Unverified | - | - |
| 16-14-426-020-0000 | 1142 S ST LOUIS AVE | Owned by City | - | PD 793 | 24 NORTH LAWNDALE | Unverified | - | - |
| 16-14-426-033-0000 | 3512 W ROOSEVELT RD | Owned by City | - | PD 793 | 24 NORTH LAWNDALE | Unverified | - | = |
| 16-15-427-012-0000 16-23-317-011-0000 | 4129 W GRENSHAW ST 2125 S PULASKI RD | Owned by City Owned by City | - | C1-2 B3-2 | 24 NORTH LAWNDALE 24 NORTH LAWNDALE | Unverified Unverified | - | - |
| 16-23-322-035-0000 | 3700 W OGDEN AVE | Owned by City | | C1-2 | 24 NORTH LAWNDALE | Unverified | | |
| 16-23-417-035-0000 | 1960 S TRUMBULL AVE | Owned by City | _ | RT-4 | 24 NORTH LAWNDALE | Unverified | - | - |
| 16-23-419-016-0000 | 1949 S HOMAN AVE | Owned by City | - | RT-4 | 24 NORTH LAWNDALE | Unverified | - | - |
| 16-24-304-018-0000 | 1951 S TROY ST | Owned by City | - | C1-2 | 24 NORTH LAWNDALE | Unverified | - | - |
| 16-23-419-015-0000 | 1941 S HOMAN AVE | Owned by City | - | RT-4 | 24 NORTH LAWNDALE | Unverified | - | - |
| 16-24-309-013-0000 | 3031 W CULLERTON ST | Owned by City | - | RT-4 | 24 SOUTH LAWNDALE | Unverified | - | - |
| 16-24-303-010-0000 | 1925 S KEDZIE AVE | Owned by City | - | B3-2 | 24 NORTH LAWNDALE | Unverified | - | - |
| 16-23-419-022-0000 | 1908 S CHRISTIANA AVE | Owned by City | - | RT-4 | 24 NORTH LAWNDALE | Unverified | - | - |
| 16-23-422-023-0000 | 1902 S KEDZIE AVE | Owned by City | - | B3-2 | 24 NORTH LAWNDALE | Unverified | - | - |
| 16-23-421-021-0000 | 1900 S SAWYER AVE | Owned by City | - | RT-4 | 24 NORTH LAWNDALE | Unverified | - | - |
| 16-23-400-097-0000 | 3536 W OGDEN AVE | Owned by City | - | C1-2 | 24 NORTH LAWNDALE | Unverified | - | - |
| 16-24-304-020-0000 | 1900 S ALBANY AVE | Owned by City | - | RT-4 | 24 NORTH LAWNDALE | Verified | | 2/3/1998 - |
| 16-24-302-038-0000 | 1855 S TROY ST | Owned by City | - | RT-4 | 24 NORTH LAWNDALE | Verified | | 9/7/1977 - |
| 16-23-400-040-0000 16-23-400-038-0000 | 1845 S CENTRAL PARK AVE 1841 S CENTRAL PARK AVE | Owned by City Owned by City | - | RT-4 RT-4 | 24 NORTH LAWNDALE 24 NORTH LAWNDALE | Unverified Unverified | - | - |
| 16-23-413-033-0000 | 1832 S SAWYER AVE | Owned by City | _ | RT-4 | 24 NORTH LAWNDALE | Unverified | _ | - |
| 16-23-409-014-0000 | 1810 S TRUMBULL AVE | Owned by City | _ | RT-4 | 24 NORTH LAWNDALE | Verified | | 9/29/1982 - |
| 16-23-404-054-0000 | 3350 W OGDEN AVE | Owned by City | - | C1-2 | 24 NORTH LAWNDALE | Unverified | - | |
| 16-23-227-023-0000 | 1559 S CHRISTIANA AVE | Owned by City | - | B3-2 | 24 NORTH LAWNDALE | Unverified | - | - |
| 16-14-422-010-0000 | 3519 W FILLMORE ST | Owned by City | - | M1-2 | 24 NORTH LAWNDALE | Unverified | - | - |
| 16-14-422-015-0000 | 3542 W GRENSHAW ST | Owned by City | - | RT-4 | 24 NORTH LAWNDALE | Unverified | - | - |
| 16-24-103-024-0000 | 1320 S ALBANY AVE | Owned by City | - | RM-5 | 24 NORTH LAWNDALE | Unverified | - | - |
| 16-24-104-012-0000 | 3146 W 15TH ST | Owned by City | - | RM-5 | 24 NORTH LAWNDALE | Unverified | - | - |
| 16-24-104-014-0000 | 3142 W 15TH ST | Owned by City | - | RM-5 | 24 NORTH LAWNDALE | Unverified | - | - |
| 16-23-300-005-0000 | 3945 W 16TH ST | Owned by City | Υ | B3-2 | 24 NORTH LAWNDALE | Partially Verified | - | - |
| 16-24-301-005-0000 | 3151 W OGDEN AVE | Owned by City | - | B3-2 | 24 NORTH LAWNDALE | Unverified | - | Ē |
| 16-23-305-008-0000 | 1621 S RIDGEWAY AVE | Owned by City | - | RT-4 | 24 NORTH LAWNDALE | Unverified | - | - |
| 16-24-100-030-0000 | 1222 S TROY ST | Owned by City | - | RM-5 | 24 NORTH LAWNDALE | Verified | | 6/23/1998 - |
| 16-23-307-036-0000 | 1650 S CENTRAL PARK AVE | Owned by City | - | RT-4 | 24 NORTH LAWNDALE | Unverified | | - |
| | | | | | | | | |

| 16-24-101-025-0000 | 1255 S TROY ST | Owned by City - | RM-5 | 24 NORTH LAWNDALE | Unverified | - |
|--------------------------------------------------------------------------------------------------------------------------------------------------------------------------------------------------------------------------------------------------------|------------------------------------------------------------------------------------------------------------------------------------------------------------------------------------------------------------------------|-------------------------------------------------------------------------------------------------------------------------------------------------------------------------------------------------------------------|--------------------------------------------------------------------------------------|-------------------------------------------------------------------------------------------------------------------------------------------------------------------------------------------------------------------------------------------|---------------------------------------------------------------------------------------------------------------------------------------------|----------------------------|
| 16-24-102-025-0000 | 1320 S TROY ST | Owned by City - | RM-5 | 24 NORTH LAWNDALE | Unverified | - |
| 16-23-226-014-0000 | 1539 S HOMAN AVE | Owned by City - | RT-4 | 24 NORTH LAWNDALE | Partially Verified | - |
| 16-23-227-004-0000 16-23-229-003-0000 | 1511 S CHRISTIANA AVE 1509 S SAWYER AVE | Owned by City - | RT-4 RT-4 | 24 NORTH LAWNDALE 24 NORTH LAWNDALE | Partially Verified | - |
| | | Owned by City - Owned by City - | RT-4 | 24 NORTH LAWNDALE | Partially Verified Partially Verified | - |
| 16-23-226-001-0000 16-24-105-020-0000 | 1503 S HOMAN AVE 3140 W 15TH PL | Owned by City - Owned by City - | RM-5 | 24 NORTH LAWNDALE | Partially Verified | |
| 16-23-218-001-0000 | 3357 W DOUGLAS BLVD | Owned by City - | RT-4 | 24 NORTH LAWNDALE | Partially Verified | |
| 16-23-410-011-0000 | 3412 W OGDEN AVE | Owned by City - | C1-2 | 24 NORTH LAWNDALE | Verified Verified | 11/5/1996 - |
| 16-22-219-010-0000 | 1427 S KEELER AVE | Owned by City - | RT-4 | 24 NORTH LAWNDALE | Verified | 9/25/1996 - |
| 16-23-422-012-0000 | 1931 S SAWYER AVE | Owned by City - | RT-4 | 24 NORTH LAWNDALE | Partially Verified | |
| 16-23-400-091-0000 | 3556 W OGDEN AVE | Owned by City - | C1-2 | 24 NORTH LAWNDALE | Partially Verified | _ |
| 16-23-400-079-0000 | 1830 S DRAKE AVE | Owned by City - | RT-4 | 24 NORTH LAWNDALE | Partially Verified | - |
| 16-23-312-035-0000 | 1822 S RIDGEWAY AVE | Owned by City - | RT-4 | 24 NORTH LAWNDALE | Partially Verified | - |
| 16-23-404-059-0000 | 1607 S HOMAN AVE | Owned by City - | RT-4 | 24 NORTH LAWNDALE | Partially Verified | |
| 16-23-406-007-0000 | 1617 S SPAULDING AVE | Owned by City - | RT-4 | 24 NORTH LAWNDALE | Partially Verified | |
| 16-23-227-043-0000 | 1558 S SPAULDING AVE | Owned by City - | B3-2 | 24 NORTH LAWNDALE | Partially Verified | |
| 16-23-228-043-0000 | 1554 S SAWYER AVE | Owned by City - | B3-2 | 24 NORTH LAWNDALE | Partially Verified | - |
| 16-24-103-017-0000 | 1300 S ALBANY AVE | Owned by City - | RM-5 | 24 NORTH LAWNDALE | Verified | 10/15/2004 - |
| 16-23-221-010-0000 | 1425 S SAWYER AVE | Owned by City - | RT-4 | 24 NORTH LAWNDALE | Partially Verified | 5/3/1980 - |
| 16-13-312-037-0000 | 3118 W ARTHINGTON ST | Owned by City - | RT-4 | 24 EAST GARFIELD PARK | Unverified | |
| 16-14-309-021-0000 | 3952 W POLK ST | Owned by City - | B3-2 | 24 WEST GARFIELD PARK | Unverified | |
| 16-13-308-026-0000 | 3103 W LEXINGTON ST | Owned by City - | RT-4 | 24 EAST GARFIELD PARK | Unverified | - |
| 16-22-203-032-0000 | 1228 S KEELER AVE | Owned by City - | RT-4 | 24 NORTH LAWNDALE | Unverified | - |
| 16-15-415-012-0000 | 1018 S KILDARE AVE | Owned by City - | M2-2 | 24 NORTH LAWNDALE | Unverified | |
| 16-14-310-038-0000 | 744 S INDEPENDENCE BLVD | Owned by City - | RM-5 | 24 WEST GARFIELD PARK | Verified | 1/6/1999 - |
| 16-22-215-026-0000 16-14-313-044-0000 | 1316 S PULASKI RD 3908 W ARTHINGTON ST | Owned by City - Owned by City - | C1-2 RT-4 | 24 NORTH LAWNDALE 24 WEST GARFIELD PARK | Unverified Unverified | - |
| | | | | | Unverified | - |
| 16-24-103-022-0000 16-22-109-039-0000 | 1316 S ALBANY AVE 1446 S KENNETH AVE | Owned by City - Owned by City - | RM-5 RT-4 | 24 NORTH LAWNDALE 24 NORTH LAWNDALE | Unverified | - |
| 16-22-110-039-0000 | 1404 S KOSTNER AVE | Owned by City - | RT-4 | 24 NORTH LAWNDALE | Unverified | - |
| 16-22-115-034-0000 | 1544 S KILBOURN AVE | Owned by City - | RT-4 | 24 NORTH LAWNDALE | Unverified | |
| 16-22-413-027-0000 | 1812 S PULASKI RD | Owned by City - | C1-2 | 24 NORTH LAWNDALE | Unverified | |
| 16-22-420-036-0000 | 2004 S PULASKI RD | Owned by City - | B3-2 | 24 NORTH LAWNDALE | Unverified | |
| 16-22-206-008-0000 | 1221 S KARLOV AVE | Owned by City - | RT-4 | 24 NORTH LAWNDALE | Unverified | |
| 16-14-318-008-0000 | 3843 W ARTHINGTON ST | Owned by City - | RT-4 | 24 WEST GARFIELD PARK | Unverified | |
| 16-15-117-018-0000 | 4626 W VAN BUREN ST | Owned by City - | M1-2 | 24 AUSTIN | Unverified | |
| 16-15-117-020-0000 | 4622 W VAN BUREN ST | Owned by City - | M1-2 | 24 AUSTIN | Unverified | _ |
| 16-15-117-021-0000 | 4620 W VAN BUREN ST | Owned by City - | M1-2 | 24 AUSTIN | Unverified | _ |
| 16-15-117-023-0000 | 4612 W VAN BUREN ST | Owned by City - | RM-6 | 24 AUSTIN | Unverified | _ |
| 16-22-116-020-0000 | 1506 S KENNETH AVE | Owned by City - | RT-4 | 24 NORTH LAWNDALE | Unverified | _ |
| 16-14-404-027-0000 | 3540 W LEXINGTON ST | Owned by City - | RT-4 | 24 EAST GARFIELD PARK | Unverified | _ |
| 16-15-312-010-0000 | 4737 W ARTHINGTON ST | Owned by City - | M1-2 | 24 AUSTIN | Unverified | _ |
| 16-22-117-030-0000 | 1536 S KOSTNER AVE | Owned by City - | RT-4 | 24 NORTH LAWNDALE | Unverified | - |
| 16-14-407-005-0000 | 3247 W FLOURNOY ST | Owned by City - | RT-4 | 24 EAST GARFIELD PARK | Unverified | |
| 16-23-420-021-0000 | 1959 S CHRISTIANA AVE | Owned by City - | RT-4 | 24 NORTH LAWNDALE | Unverified | |
| 16-24-300-001-0000 | 1603 S KEDZIE AVE | Owned by City - | B1-1 | 24 NORTH LAWNDALE | Unverified | |
| 16-24-105-022-0000 | 3134 W 15TH PL | Owned by City - | RM-5 | 24 NORTH LAWNDALE | Unverified | |
| 16-14-403-037-0000 | 3208 W FLOURNOY ST | Owned by City - | B3-2 | 24 EAST GARFIELD PARK | Verified | 6/30/1971 - |
| 16-15-422-041-0000 | 1122 S KEELER AVE | Owned by City - | RT-4 | 24 NORTH LAWNDALE | Verified | 2/14/1975 - |
| 16-22-223-023-0000 | 1518 S KOLIN AVE | Owned by City - | RT-4 | 24 NORTH LAWNDALE | Unverified | - |
| 16-14-303-003-0000 | 617 S INDEPENDENCE BLVD | Owned by City - | B3-3 | 24 EAST GARFIELD PARK | Unverified | - |
| 16-22-225-025-0000 | 1522 S TRIPP AVE | Owned by City - | RT-4 | 24 NORTH LAWNDALE | Unverified | - |
| 16-14-426-021-0000 | 3558 W ROOSEVELT RD | Owned by City - | M1-1 | 24 NORTH LAWNDALE | Unverified | |
| 16-14-426-022-0000 | 3554 W ROOSEVELT RD | Owned by City - | M1-1 | 24 NORTH LAWNDALE | Unverified | |
| 16-23-313-004-0000 | 1811 S RIDGEWAY AVE | Owned by City - | RT-4 | 24 NORTH LAWNDALE | Unverified | |
| 16-23-129-035-0000 | 1540 S CENTRAL PARK AVE | Owned by City - | RT-4 | 24 NORTH LAWNDALE | Unverified | |
| 16-23-321-031-0000 | 1930 S RIDGEWAY AVE | Owned by City - | RT-4 | 24 NORTH LAWNDALE | Unverified | |
| 16-23-420-038-0000 | 1946 S SPAULDING AVE | Owned by City - | RT-4 | 24 NORTH LAWNDALE | Unverified | |
| 16-23-316-004-0000 | 1909 S PULASKI RD | Owned by City - | B3-2 | 24 NORTH LAWNDALE | Unverified | |
| 16-24-304-028-0000 | 1930 S ALBANY AVE | Owned by City - | RT-4 | 24 NORTH LAWNDALE | Verified | 10/18/1976 - |
| 16-23-421-023-0000 | 1904 S SAWYER AVE | Owned by City - | RT-4 | 24 NORTH LAWNDALE | Verified Unverified | 8/5/1986 - |
| 16-23-422-024-0000 | 1906 S KEDZIE AVE | Owned by City - | B3-2 | 24 NORTH LAWNDALE | Unverified | - |
| 16-23-311-043-0000 16-23-408-040-0000 | 1848 S HAMLIN AVE 3516 W OGDEN AVE | Owned by City - Owned by City - | RT-4 C1-2 | 24 NORTH LAWNDALE 24 NORTH LAWNDALE | Unverified | - |
| 16-23-309-006-0000 | 1815 S HARDING AVE | | RT-4 | 24 NORTH LAWNDALE | Unverified | - |
| 16-23-406-027-0000 | 3262 W OGDEN AVE | Owned by City - Owned by City - | C1-2 | 24 NORTH LAWNDALE | Unverified | - |
| 16-23-406-029-0000 | 3254 W OGDEN AVE | | C1-2 | 24 NORTH LAWNDALE | Unverified | - |
| 16-23-406-033-0000 | 3244 W OGDEN AVE | Owned by City - Owned by City - | C1-2 C1-2 | 24 NORTH LAWNDALE | Unverified | - |
| 16-23-406-008-0000 | 1621 S SPAULDING AVE | Owned by City - | RT-4 | 24 NORTH LAWNDALE | Unverified | |
| 16-23-406-019-0000 | 1608 S SAWYER AVE | Owned by City - | RT-4 | 24 NORTH LAWNDALE | Unverified | |
| 16-23-229-022-0000 | 1559 S SAWYER AVE | Owned by City - | B3-2 | 24 NORTH LAWNDALE | Unverified | _ |
| 16-23-226-018-0000 | 1549 S HOMAN AVE | Owned by City - | RT-4 | 24 NORTH LAWNDALE | Unverified | _ |
| 16-14-422-003-0000 | 1113 S CENTRAL PARK AVE | Owned by City - | RT-4 | 24 NORTH LAWNDALE | Unverified | - |
| 16-15-425-014-0000 | 4326 W ROOSEVELT RD | Owned by City - | PD 1352 | 24 NORTH LAWNDALE | Unverified | _ |
| 16-15-415-017-0000 | 1133 S KOSTNER AVE | Owned by City - | PD 1352 | 24 NORTH LAWNDALE | Unverified | - |
| 16-15-416-026-0000 | 4218 W TAYLOR ST | Owned by City - | M1-2 | 24 WEST GARFIELD PARK | Unverified | - |
| 16-15-417-037-0000 | 4114 W TAYLOR ST | Owned by City - | M1-1 | 24 WEST GARFIELD PARK | Unverified | |
| 16-15-422-014-0000 | 4225 W FILLMORE ST | Owned by City - | RT-4 | 24 NORTH LAWNDALE | Unverified | - |
| 16-23-125-006-0000 | 1519 S AVERS AVE | Owned by City - | RT-4 | 24 NORTH LAWNDALE | Unverified | |
| 16-23-220-013-0000 | 1429 S SPAULDING AVE | Owned by City - | RT-4 | 24 NORTH LAWNDALE | Unverified | - |
| 16-23-304-017-0000 | 1649 S HAMLIN AVE | Owned by City - | RT-4 | 24 NORTH LAWNDALE | Unverified | - |
| 16-23-304-024-0000 | 1610 S RIDGEWAY AVE | Owned by City - | RT-4 | 24 NORTH LAWNDALE | Unverified | |
| 16-24-101-018-0000 | 1229 S TROY ST | Owned by City - | RM-5 | 24 NORTH LAWNDALE | Verified | 6/8/1987 - |
| 16-23-106-003-0000 | 3621 W ROOSEVELT RD | Owned by City - | B3-2 | 24 NORTH LAWNDALE | Unverified | - |
| | 1435 S AVERS AVE | Owned by City - | RT-4 | 24 NORTH LAWNDALE | Unverified | - |
| 16-23-117-012-0000 | | Owned by City - | RT-4 | 24 NORTH LAWNDALE | Unverified | = |
| 16-23-121-026-0000 | 1432 S CENTRAL PARK AVE | | RM-5 | 24 NORTH LAWNDALE | Unverified | - |
| 16-23-121-026-0000 16-24-101-039-0000 | 1248 S ALBANY AVE | Owned by City - | | | | |
| 16-23-121-026-0000 16-24-101-039-0000 16-23-214-006-0000 | 1248 S ALBANY AVE 1417 S CENTRAL PARK AVE | Owned by City - | RT-4 | 24 NORTH LAWNDALE | Unverified | - |
| 16-23-121-026-0000 16-24-101-039-0000 16-23-214-006-0000 16-23-214-010-0000 | 1248 S ALBANY AVE 1417 S CENTRAL PARK AVE 1429 S CENTRAL PARK AVE | Owned by City - Owned by City - | RT-4 RT-4 | 24 NORTH LAWNDALE | Unverified | - |
| 16-23-121-026-0000 16-24-101-039-0000 16-23-214-006-0000 16-23-214-010-0000 16-23-107-005-0000 | 1248 S ALBANY AVE 1417 S CENTRAL PARK AVE 1429 S CENTRAL PARK AVE 1323 S PULASKI RD | Owned by City - Owned by City - Owned by City - | RT-4 RT-4 RT-4 | 24 NORTH LAWNDALE 24 NORTH LAWNDALE | Unverified Unverified | |
| 16-23-121-026-0000 16-24-101-039-0000 16-23-214-006-0000 16-23-214-010-0000 16-23-107-005-0000 16-23-108-026-0000 | 1248 S ALBANY AVE 1417 S CENTRAL PARK AVE 1429 S CENTRAL PARK AVE 1323 S PULASKI RD 1330 S SPRINGFIELD AVE | Owned by City - Owned by City - Owned by City - Owned by City - | RT-4 RT-4 RT-4 RT-4 | 24 NORTH LAWNDALE 24 NORTH LAWNDALE 24 NORTH LAWNDALE | Unverified Unverified Unverified | |
| 16-23-121-026-0000 16-24-101-039-0000 16-23-214-09-0000 16-23-214-010-0000 16-23-107-005-0000 16-23-108-026-0000 16-23-221-029-0000 | 1248 S ALBANY AVE 1417 S CENTRAL PARK AVE 1429 S CENTRAL PARK AVE 1323 S PULASKI RD 1330 S SPRINGFIELD AVE 1438 S KEDZIE AVE | Owned by City - | RT-4 RT-4 RT-4 RT-4 B3-2 | 24 NORTH LAWNDALE 24 NORTH LAWNDALE 24 NORTH LAWNDALE 24 NORTH LAWNDALE | Unverified Unverified Unverified Partially Verified | |
| 16-23-121-026-0000 16-24-101-039-0000 16-23-214-006-0000 16-23-214-010-0000 16-23-107-005-0000 16-23-2108-026-0000 16-23-221-029-0000 16-23-221-029-0000 | 1248 S ALBANY AVE 1417 S CENTRAL PARK AVE 1429 S CENTRAL PARK AVE 1323 S PULASKI RD 1330 S SPRINGFIELD AVE 1438 S KEDZIE AVE 1436 S SPAULDING AVE | Owned by City - | RT-4 RT-4 RT-4 RT-4 B3-2 RT-4 | 24 NORTH LAWNDALE | Unverified Unverified Unverified Partially Verified Partially Verified | |
| 16-23-121-026-0000 16-24-101-039-0000 16-23-214-006-0000 16-23-214-010-0000 16-23-108-026-0000 16-23-108-026-0000 16-23-221-029-0000 16-23-221-015-0000 | 1248 S ALBANY AVE 1417 S CENTRAL PARK AVE 1429 S CENTRAL PARK AVE 1323 S PULASKI RD 1330 S SPRINGFIELD AVE 1438 S KEDZIE AVE 1436 S SPAULDING AVE 1437 S SAWYER AVE | Owned by City | RT-4 RT-4 RT-4 RT-4 B3-2 RT-4 RT-4 | 24 NORTH LAWNDALE | Unverified Unverified Unverified Partially Verified Partially Verified Partially Verified | |
| 16-23-121-026-0000 16-24-101-039-0000 16-23-214-006-0000 16-23-214-010-0000 16-23-107-005-0000 16-23-108-026-0000 16-23-221-029-0000 16-23-219-028-0000 16-23-219-028-0000 16-23-219-038-0000 16-23-219-038-0000 | 1248 S ALBANY AVE 1417 S CENTRAL PARK AVE 1429 S CENTRAL PARK AVE 1323 S PULASKI RD 1330 S SPRINGFIELD AVE 1438 S KEDZIE AVE 1436 S SPAULDING AVE 1437 S SAWYER AVE 1310 S ALBANY AVE | Owned by City - | RT-4 RT-4 RT-4 RT-4 B3-2 RT-4 RT-4 | 24 NORTH LAWNDALE | Unverified Unverified Unverified Partially Verified Partially Verified Partially Verified Partially Verified | |
| 16-23-121-026-0000 16-24-101-039-0000 16-23-214-006-0000 16-23-214-010-0000 16-23-108-026-0000 16-23-210-029-0000 16-23-221-015-0000 16-23-221-015-0000 16-24-103-020-0000 16-24-101-014-0000 | 1248 S ALBANY AVE 1417 S CENTRAL PARK AVE 1429 S CENTRAL PARK AVE 1323 S PULASKI RD 1330 S SPRINGFIELD AVE 1438 S KEDZIE AVE 1436 S SPAULDING AVE 1437 S SAWYER AVE 1310 S ALBANY AVE 1225 S TROY ST | Owned by City | RT-4 RT-4 RT-4 RT-4 B3-2 RT-4 RT-4 RM-5 | 24 NORTH LAWNDALE | Unverified Unverified Unverified Partially Verified Partially Verified Partially Verified Partially Verified Verified | |
| 16-23-121-026-0000 16-24-101-039-0000 16-23-214-006-0000 16-23-214-010-0000 16-23-108-026-0000 16-23-108-026-0000 16-23-221-029-0000 16-23-221-015-0000 16-23-221-015-0000 16-24-103-020-0000 16-24-103-020-0000 16-24-103-020-0000 16-24-103-020-0000 | 1248 S ALBANY AVE 1417 S CENTRAL PARK AVE 1429 S CENTRAL PARK AVE 1323 S PULASKI RD 1330 S SPRINGFIELD AVE 1438 S KEDZIE AVE 1436 S SPAULDING AVE 1437 S SAWYER AVE 1310 S ALBANY AVE 1225 S TROY ST 1310 S PULASKI RD | Owned by City | RT-4 RT-4 RT-4 RT-4 B3-2 RT-4 RT-4 RM-5 RM-5 C1-2 | 24 NORTH LAWNDALE | Unverified Unverified Unverified Partially Verified Partially Verified Partially Verified Verified Verified Verified | |
| 16-23-121-026-0000 16-24-101-039-0000 16-23-214-006-0000 16-23-214-010-0000 16-23-107-005-0000 16-23-107-005-0000 16-23-219-005-0000 16-23-219-028-0000 16-23-219-028-0000 16-24-103-00000 16-24-103-00000 16-24-101-014-0000 | 1248 S ALBANY AVE 1417 S CENTRAL PARK AVE 1429 S CENTRAL PARK AVE 1323 S PULASKI RD 1330 S SPRINGFIELD AVE 1438 S KEDZIE AVE 1436 S SPAULDING AVE 1437 S SAWYER AVE 1210 S ALBANY AVE 1225 S TROY ST 1310 S PULASKI RD | Owned by City | RT-4 RT-4 RT-4 RT-4 B3-2 RT-4 RT-4 RM-5 | 24 NORTH LAWNDALE | Unverified Unverified Unverified Partially Verified Partially Verified Partially Verified Partially Verified Verified Unverified Unverified | 3/30/1978 - 3/14/2006 - |
| 16-23-121-026-0000 16-24-101-039-0000 16-23-214-006-0000 16-23-214-010-0000 16-23-108-026-0000 16-23-108-026-0000 16-23-221-029-0000 16-23-221-015-0000 16-23-221-015-0000 16-24-103-020-0000 16-24-103-020-0000 16-24-103-020-0000 16-24-103-020-0000 | 1248 S ALBANY AVE 1417 S CENTRAL PARK AVE 1429 S CENTRAL PARK AVE 1323 S PULASKI RD 1330 S SPRINGFIELD AVE 1438 S KEDZIE AVE 1436 S SPAULDING AVE 1437 S SAWYER AVE 1310 S ALBANY AVE 1225 S TROY ST 1310 S PULASKI RD | Owned by City | RT-4 RT-4 RT-4 RT-4 B3-2 RT-4 RT-4 RM-5 RM-5 C1-2 RT-4 | 24 NORTH LAWNDALE | Unverified Unverified Unverified Partially Verified Partially Verified Partially Verified Verified Verified Verified | |

| 16-23-422-008-0000 | 1921 S SAWYER AVE | Owned by City | - | RT-4 | 24 NORTH LAWNDALE | Partially Verified | - |
|------------------------------------------|------------------------------------------------|--------------------------------|---|--------------|--------------------------------------------|------------------------------------------|--------------|
| 16-23-424-009-0000 | 2121 S TRUMBULL AVE | Owned by City | - | RT-4 | 24 SOUTH LAWNDALE | Partially Verified | - |
| 16-23-412-013-0000 | 1835 S CHRISTIANA AVE | Owned by City | - | RT-4 | 24 NORTH LAWNDALE | Partially Verified | - |
| 16-23-400-041-0000 16-23-311-002-0000 | 1849 S CENTRAL PARK AVE 1807 S AVERS AVE | Owned by City Owned by City | - | RT-4 RT-4 | 24 NORTH LAWNDALE 24 NORTH LAWNDALE | Partially Verified | - |
| | | | - | RT-4 | | Partially Verified | 11/9/1989 - |
| 16-22-204-032-0000 16-13-316-030-0000 | 1238 S KEDVALE AVE 3138 W TAYLOR ST | Owned by City Owned by City | - | C1-2 | 24 NORTH LAWNDALE 24 EAST GARFIELD PARK | Verified Unverified | 11/3/1305 |
| 16-15-400-025-0000 | 4326 W FLOURNOY ST | Owned by City | - | RS-3 | 24 WEST GARFIELD PARK | Unverified | |
| 16-15-409-002-0000 | 4219 W FIFTH AVE | Owned by City | - | RT-4 | 24 WEST GARFIELD PARK | Unverified | |
| 16-22-202-007-0000 | 4243 W ROOSEVELT RD | | - | C1-2 | 24 NORTH LAWNDALE | Unverified | - |
| 16-22-202-007-0000 | 1356 S KEELER AVE | Owned by City Owned by City | - | RT-4 | 24 NORTH LAWNDALE 24 NORTH LAWNDALE | Unverified | - |
| 16-22-211-044-0000 | 1358 S KEELER AVE | Owned by City | | RT-4 | 24 NORTH LAWNDALE | Unverified | |
| 16-14-324-039-0000 | 1104 S INDEPENDENCE BLVD | Owned by City | | RT-4 | 24 NORTH LAWNDALE | Unverified | |
| 16-22-109-017-0000 | 1445 S KILBOURN AVE | Owned by City | - | RT-4 | 24 NORTH LAWNDALE | Unverified | |
| 16-22-109-018-0000 | 1449 S KILBOURN AVE | Owned by City | | RT-4 | 24 NORTH LAWNDALE | Unverified | |
| 16-14-328-041-0000 | 3712 W ROOSEVELT RD | Owned by City | | C1-2 | 24 NORTH LAWNDALE | Unverified | |
| 16-24-102-024-0000 | 1316 S TROY ST | Owned by City | | RM-5 | 24 NORTH LAWNDALE | Unverified | |
| 16-24-100-020-0000 | 1243 S KEDZIE AVE | Owned by City | _ | B3-3 | 24 NORTH LAWNDALE | Unverified | |
| 16-22-115-028-0000 | 1530 S KILBOURN AVE | Owned by City | | RT-4 | 24 NORTH LAWNDALE | Unverified | |
| 16-23-100-008-0000 | 3939 W ROOSEVELT RD | Owned by City | | B3-2 | 24 NORTH LAWNDALE | Unverified | |
| 16-14-320-020-0000 | 1012 S INDEPENDENCE BLVD | Owned by City | | B1-1 | 24 NORTH LAWNDALE | Unverified | |
| 16-14-401-018-0000 | 3401 W HARRISON ST | Owned by City | _ | M1-3 | 24 EAST GARFIELD PARK | Unverified | |
| 16-15-310-039-0000 | 4710 W ARTHINGTON ST | Owned by City | _ | M1-2 | 24 AUSTIN | Unverified | |
| 16-15-312-038-0000 | 917 S CICERO AVE | Owned by City | - | M1-2 | 24 AUSTIN | Unverified | _ |
| 16-23-103-003-0000 | 3819 W ROOSEVELT RD | Owned by City | - | B3-2 | 24 NORTH LAWNDALE | Unverified | _ |
| 16-23-103-012-0000 | 1237 S AVERS AVE | Owned by City | - | RT-4 | 24 NORTH LAWNDALE | Unverified | _ |
| 16-23-103-031-0000 | 1248 S INDEPENDENCE BLVD | Owned by City | - | RT-4 | 24 NORTH LAWNDALE | Unverified | _ |
| 16-23-101-043-0000 | 1254 S SPRINGFIELD AVE | Owned by City | - | RT-4 | 24 NORTH LAWNDALE | Verified | 11/1/1991 - |
| 16-13-325-029-0000 | 1128 S ALBANY AVE | Owned by City | - | RT-4 | 24 NORTH LAWNDALE | Partially Verified | 8/23/1977 - |
| 16-24-303-002-0000 | 1903 S KEDZIE AVE | Owned by City | - | B3-2 | 24 NORTH LAWNDALE | Verified | 6/26/2002 - |
| 16-24-106-030-0000 | 3122 W 16TH ST | Owned by City | - | RM-5 | 24 NORTH LAWNDALE | Unverified | - |
| 16-23-228-001-0000 | 1501 S SPAULDING AVE | Owned by City | - | RT-4 | 24 NORTH LAWNDALE | Unverified | - |
| 16-22-211-024-0000 | 1302 S KEELER AVE | Owned by City | - | C1-2 | 24 NORTH LAWNDALE | Verified | 7/17/2003 - |
| 16-22-221-019-0000 | 1449 S KARLOV AVE | Owned by City | - | RT-4 | 24 NORTH LAWNDALE | Unverified | - |
| 16-22-224-012-0000 | 1533 S KOLIN AVE | Owned by City | _ | RT-4 | 24 NORTH LAWNDALE | Unverified | _ |
| 16-23-314-057-0000 | 1854 S MILLARD AVE | Owned by City | _ | RT-4 | 24 NORTH LAWNDALE | Unverified | _ |
| 16-23-216-013-0000 | 1443 S ST LOUIS AVE | Owned by City | - | RT-4 | 24 NORTH LAWNDALE | Verified | 8/20/1992 - |
| 16-23-312-037-0000 | 1828 S RIDGEWAY AVE | Owned by City | _ | RT-4 | 24 NORTH LAWNDALE | Unverified | |
| 16-15-311-024-0000 | 4711 W ARTHINGTON ST | Owned by City | _ | M1-2 | 24 AUSTIN | Verified | 5/18/2000 - |
| 16-23-317-003-0000 | 2107 S PULASKI RD | Owned by City | _ | B3-2 | 24 NORTH LAWNDALE | Unverified | |
| 16-24-303-020-0000 | 1957 S KEDZIE AVE | Owned by City | _ | B3-2 | 24 NORTH LAWNDALE | Unverified | |
| 16-24-309-016-0000 | 3023 W CULLERTON ST | Owned by City | _ | RT-4 | 24 SOUTH LAWNDALE | Unverified | |
| 16-24-304-012-0000 | 1925 S TROY ST | Owned by City | _ | RT-4 | 24 NORTH LAWNDALE | Verified | 11/14/1986 - |
| 16-24-303-011-0000 | 1929 S KEDZIE AVE | Owned by City | | B3-2 | 24 NORTH LAWNDALE | Unverified | 11/14/1500 |
| 16-24-304-024-0000 | 1914 S ALBANY AVE | Owned by City | - | RT-4 | 24 NORTH LAWNDALE | Verified | 11/18/2004 - |
| 16-23-315-012-0000 | 1835 S MILLARD AVE | Owned by City | - | RT-4 | 24 NORTH LAWNDALE | Unverified | 11/18/2004 - |
| | 1809 S RIDGEWAY AVE | | - | RT-4 | 24 NORTH LAWNDALE | Unverified | |
| 16-23-313-003-0000 16-23-400-027-0000 | 1809 S CENTRAL PARK AVE | Owned by City | - | RT-4 | 24 NORTH LAWNDALE 24 NORTH LAWNDALE | Verified | |
| 16-23-400-027-0000 | 1801 S HARDING AVE | Owned by City | - | RT-4 | 24 NORTH LAWNDALE 24 NORTH LAWNDALE | Unverified | 7/21/1980 - |
| | | Owned by City | - | | | | - |
| 16-23-406-031-0000 | 3250 W OGDEN AVE | Owned by City | - | C1-2 | 24 NORTH LAWNDALE | Unverified | - |
| 16-24-300-002-0000 | 1609 S KEDZIE AVE | Owned by City | - | B1-1 | 24 NORTH LAWNDALE | Unverified | - |
| 16-23-227-040-0000 | 1550 S SPAULDING AVE | Owned by City | - | RT-4 | 24 NORTH LAWNDALE | Unverified | - |
| 16-23-228-020-0000 | 1551 S SPAULDING AVE | Owned by City | - | RT-4 | 24 NORTH LAWNDALE | Unverified | - |
| 16-15-425-001-0000 | 1137 S KOSTNER AVE | Owned by City | - | PD 1352 | 24 NORTH LAWNDALE | Unverified | - |
| 16-23-125-005-0000 | 1515 S AVERS AVE | Owned by City | - | RT-4 | 24 NORTH LAWNDALE | Unverified | - |
| 16-24-104-015-0000 | 3138 W 15TH ST | Owned by City | - | RM-5 | 24 NORTH LAWNDALE | Unverified | - |
| 16-23-301-020-0000 | 1649 S HARDING AVE | Owned by City | - | RT-4 | 24 NORTH LAWNDALE | Unverified | - |
| 16-23-224-038-0000 | 1548 S TRUMBULL AVE | Owned by City | - | RT-4 | 24 NORTH LAWNDALE | Unverified | - |
| 16-23-115-011-0000 | 1421 S HARDING AVE | Owned by City | - | RT-4 | 24 NORTH LAWNDALE | Unverified | - |
| 16-23-305-010-0000 | 1627 S RIDGEWAY AVE | Owned by City | - | RT-4 | 24 NORTH LAWNDALE | Unverified | - |
| 16-23-120-008-0000 16-23-121-027-0000 | 3635 W DOUGLAS BLVD 1434 S CENTRAL PARK AVE | Owned by City | - | RT-4 RT-4 | 24 NORTH LAWNDALE 24 NORTH LAWNDALE | Unverified Unverified | - |
| | | Owned by City | - | RT-4 | 24 NORTH LAWNDALE | Unverified | |
| 16-23-214-021-0000 | 1426 S DRAKE AVE | Owned by City | - | B3-3 | | | - |
| 16-24-102-005-0000 | 1311 S KEDZIE AVE | Owned by City | - | RT-4 | 24 NORTH LAWNDALE | Unverified Unverified | - |
| 16-23-217-006-0000 | 1425 S TRUMBULL AVE 4652 W FLOURNOY ST | Owned by City | - | M1-2 | 24 NORTH LAWNDALE | Verified | 8/11/1992 - |
| 16-15-301-020-0000 | | Owned by City | - | | 24 AUSTIN | Partially Verified | 8/11/1992 - |
| 16-23-227-009-0000 | 1525 S CHRISTIANA AVE | Owned by City | - | RT-4 | 24 NORTH LAWNDALE | , | - |
| 16-23-227-003-0000 | 1509 S CHRISTIANA AVE | Owned by City | - | RT-4 | 24 NORTH LAWNDALE | Partially Verified | - |
| 16-23-227-002-0000 | 1507 S CHRISTIANA AVE 1444 S SAWYER AVE | Owned by City | - | RT-4 | 24 NORTH LAWNDALE 24 NORTH LAWNDALE | Partially Verified | - |
| 16-23-220-027-0000 | | Owned by City | - | RT-4 | | Partially Verified | - |
| 16-23-221-009-0000 16-23-211-028-0000 | 1421 S SAWYER AVE 3314 W DOUGLAS BLVD | Owned by City | - | RT-4 RT-4 | 24 NORTH LAWNDALE 24 NORTH LAWNDALE | Partially Verified Partially Verified | - |
| 16-23-211-028-0000 16-24-102-009-0000 | 1321 S KEDZIE AVE | Owned by City Owned by City | - | R1-4 B3-3 | 24 NORTH LAWNDALE 24 NORTH LAWNDALE | Partially Verified | - |
| 16-24-102-009-0000 16-22-221-009-0000 | 1321 S KEDZIE AVE 1419 S KARLOV AVE | Owned by City Owned by City | - | B3-3 RT-4 | 24 NORTH LAWNDALE 24 NORTH LAWNDALE | Partially Verified Partially Verified | 10/26/1970 - |
| 16-22-221-009-0000 | 1925 S HARDING AVE | Owned by City Owned by City | - | RT-4 | 24 NORTH LAWNDALE 24 NORTH LAWNDALE | Partially Verified | 10/20/19/0 - |
| 16-23-426-008-0000 | 2119 S CHRISTIANA AVE | Owned by City | - | RT-4 | 24 SOUTH LAWNDALE | Partially Verified | - |
| 16-23-419-021-0000 | 1906 S CHRISTIANA AVE | Owned by City | - | RT-4 | 24 NORTH LAWNDALE | Partially Verified | |
| 16-23-408-044-0000 | 3506 W OGDEN AVE | Owned by City | _ | C1-2 | 24 NORTH LAWNDALE | Partially Verified | - |
| 16-23-309-008-0000 | 1819 S HARDING AVE | Owned by City | - | RT-4 | 24 NORTH LAWNDALE | Partially Verified | |
| 16-23-308-021-0000 | 1802 S HARDING AVE | Owned by City | - | RT-4 | 24 NORTH LAWNDALE | Partially Verified | |
| 16-23-404-027-0000 | 1801 S HOMAN AVE | | - | RT-4 | 24 NORTH LAWNDALE | Partially Verified | |
| 16-23-404-027-0000 | 3319 W LEXINGTON ST | Owned by City Owned by City | _ | RT-4 | 24 EAST GARFIELD PARK | Partially Verified | 11/8/1973 - |
| 16-14-410-017-0000 | 3350 W POLK ST | | | PD 535 | 24 EAST GARFIELD PARK | Verified | 8/20/2009 - |
| 16-22-213-012-0000 | 1328 S KARLOV AVE | Owned by City Owned by City | _ | RT-4 | 24 NORTH LAWNDALE | Unverified | 0/20/2009 - |
| 16-22-213-012-0000 | 3840 W ROOSEVELT RD | Owned by City | - | C1-2 | 24 NORTH LAWNDALE | Unverified | |
| 16-14-328-051-0000 | 3636 W ROOSEVELT RD | Owned by City | _ | C1-2 C1-2 | 24 NORTH LAWNDALE 24 NORTH LAWNDALE | Unverified | - |
| 16-23-213-015-0000 | 1312 S KEDZIE AVE | Owned by City | _ | B3-3 | 24 NORTH LAWNDALE 24 NORTH LAWNDALE | Unverified | - |
| 16-22-109-030-0000 | 1416 S KENNETH AVE | Owned by City | _ | RT-4 | 24 NORTH LAWNDALE | Unverified | - |
| 16-22-110-030-0000 | 1400 S KOSTNER AVE | Owned by City | - | RT-4 | 24 NORTH LAWNDALE | Unverified | - |
| 16-22-110-022-0000 | 1440 S KOSTNER AVE | Owned by City | - | RT-4 | 24 NORTH LAWNDALE | Unverified | - |
| 16-22-208-017-0000 | 1343 S KOSTNER AVE | Owned by City Owned by City | _ | RT-4 | 24 NORTH LAWNDALE 24 NORTH LAWNDALE | Unverified | - |
| 16-22-208-017-0000 | 4624 W VAN BUREN ST | Owned by City | _ | M1-2 | 24 AUSTIN | Unverified | - |
| 16-14-401-042-0000 | 610 S HOMAN AVE | Owned by City Owned by City | - | M1-3 | 24 EAST GARFIELD PARK | Unverified | - |
| 16-22-229-033-0000 | 1540 S KOMENSKY AVE | Owned by City | _ | RT-4 | 24 NORTH LAWNDALE | Unverified | - |
| 16-22-400-014-0000 | 4319 W 16TH ST | Owned by City | _ | C1-2 | 24 NORTH LAWNDALE | Unverified | - |
| 16-22-400-014-0000 | 4313 W 16TH ST | Owned by City | _ | C1-2 C1-2 | 24 NORTH LAWNDALE | Unverified | - |
| 16-22-117-031-0000 | 1538 S KOSTNER AVE | Owned by City | - | RT-4 | 24 NORTH LAWNDALE | Unverified | - |
| 16-22-117-031-0000 | 4408 W 16TH ST | Owned by City | _ | B3-1 | 24 NORTH LAWNDALE | Unverified | - |
| 16-22-117-040-0000 | 4732 W FIFTH AVE | Owned by City | _ | M1-2 | 24 AUSTIN | Unverified | - |
| 16-15-312-029-0000 | 4732 W FIFTH AVE 4728 W FIFTH AVE | Owned by City | _ | M1-2 | 24 AUSTIN 24 AUSTIN | Unverified | - |
| 16-13-304-011-0000 | 3135 W FLOURNOY ST | Owned by City | - | RT-4 | 24 EAST GARFIELD PARK | Unverified | - |
| | | ,, | | | | | |

| 16-14-323-013-0000 16-14-410-036-0000 | | Occurred by Chris | RT-4 | 24 NORTH LAWNER ALE | Unverified | |
|-----------------------------------------------------------------------------------------------------------------------------------------------------------------------------------------------------------------------------------------------------------------------------------------------------------------------------------------------------------------------------------------------------------------------------------------------------------------------------------------------------------------------------------------------------------------------------------------------------------------------------------------------------------------------------------------------------------------------------------------------------------------------------------------------------------------------------------------------------------------------------------------------------------------------------------------------------------------------------------------------------------------------------------------------------------------------------------------------------------------------------------------------------------------------------------------------------------------------------------------------------------------------------------------------------------------------------------------------------------------------------------------------------------------------------------------------------------------------------------------------------------------------------------------------------------------------------------------------------------------------------------------------------------------------------------------------------------------------------------------------------------------------------------------------------------------------------------------------------------------------------------------|--------------------------------------------------------------------------------------------------------------------------------------------------------------------------------------------------------------------------------------------------------------------------------------------------------------------------------------------------------------------------------------------------------------------------------------------------------------------------------------------------------------------------------------------------------------------------------------------------------------------------------------------------------------------------------------------------------------------------------------------------------------------------------------------------------------------------------------------------------------------------------------------------------------------------------------------------------------------------------------------------------------------------------------------------------------------------------------------------------------------------------------------------------------------------------------------------------------------------------------------------------------------------------------------------------------------------------------------------------------------------------------------------------------------------------------------------------------------------------------------------------------------------------------------------------------------------------------------------------------------------------------------------------------------------------------------------------------------------------------------------------------------------------------------------|---------------------------------------------------------------------------------------------------------------------------------------------------------------------------------------------------------------------------------------------------------------------------------------------------------------------------------------------------------------------------------------------------------------------------------------------------------------------------------------------------------------------------------------------------------------------------------------------------------------------------------------------------------------------------------------------------------------------------------------------------------------------------------------------------------------------------------------------------------------------------------------------------------------------------------------------------------------------------------------------------------------------------------------------------------------------------------------------------------------------------------------------------------------------------------------------------------------------------------------|----------------------------------------------------------------------------------------------------------------------------------------------------------------------------------------------------|--------------------------------------------------------------------------------------------------------------------------------------------------------------------------------------------------------------------------------------------------------------------------------------------------------------------------------------------------------------------------------------------------------------------------------------------------------------------------------------------------------------------------------------------------------------------------------------------------------------------------------------------------------------------------------------------------------------------------------------------------------------------------------------------------------------------------------------------------------------------------------------------------------------------------------------------------------------------------------------------------------------------------------------------------------------------------------------------------------------------------------------------------------------------------------------------------------------------------------------------------------------------------------------------------------------------------------------------------------------------------------------------------------------------------------------------------------------------------------------------------------------------------------------------------------------------------------------------------------------------------------------------------------------------------------------------------------------------------------------------------------------------------------------------------------------------------------------------------------------------------------------------------------------------------------------------------------------------------------------------------------------------------------------------------------------------------------------------------------------------------------|-------------------------------------------------------------------------------------------------------------------------------------------------------------------------------------------------------------------------------------------------------------------------------------------------------------------------------------------------------------------------------------------------------------------------------------------------------------------------------------------------------------------------------------------------------------------------------------------------------------------------------------------------------------------------------------------------------------------------------------------------------------------------------------------------------------------------------------------------------------|--------------------------------------------------------------------------------|
| | 3941 W FILLMORE ST 3356 W POLK ST | Owned by City - | | 24 NORTH LAWNDALE 24 EAST GARFIELD PARK | Verified | 8/20/2009 - |
| 46 45 400 047 0000 | | Owned by City - | PD 535 | | | |
| 16-15-409-017-0000 | 814 S KEELER AVE | Owned by City - | RS-3 | 24 WEST GARFIELD PARK | Verified | 1/20/1982 - |
| 16-24-106-012-0000 | 3145 W 15TH PL | Owned by City - | RM-5 | 24 NORTH LAWNDALE | Unverified | - |
| 16-24-105-037-0000 | 1520 S ALBANY AVE | Owned by City - | RM-5 | 24 NORTH LAWNDALE | Unverified | = = |
| 16-22-220-036-0000 | 1458 S KARLOV AVE | Owned by City - | RT-4 | 24 NORTH LAWNDALE | Unverified | - |
| 16-22-224-008-0000 | 1523 S KOLIN AVE | Owned by City - | RT-4 | 24 NORTH LAWNDALE | Unverified | |
| 16-22-224-013-0000 | 1535 S KOLIN AVE | Owned by City - | RT-4 | 24 NORTH LAWNDALE | Unverified | - |
| 16-22-224-022-0000 | 1512 S KILDARE AVE | Owned by City - | RT-4 | 24 NORTH LAWNDALE | Unverified | - |
| 16-22-225-034-0000 | 4234 W 16TH ST | Owned by City - | C1-2 | 24 NORTH LAWNDALE | Unverified | |
| | | | RT-4 | 24 NORTH LAWNDALE | Unverified | |
| 16-22-226-010-0000 | 1527 S TRIPP AVE | Owned by City - | | | | - |
| 16-22-228-039-0000 | 4106 W 16TH ST | Owned by City - | B3-2 | 24 NORTH LAWNDALE | Unverified | - |
| 16-14-426-011-0000 | 3527 W GRENSHAW ST | Owned by City - | RT-4 | 24 NORTH LAWNDALE | Unverified | - |
| 16-14-426-028-0000 | 3524 W ROOSEVELT RD | Owned by City - | PD 793 | 24 NORTH LAWNDALE | Unverified | = = |
| 16-15-427-033-0000 | 4122 W ROOSEVELT RD | Owned by City - | C1-2 | 24 NORTH LAWNDALE | Unverified | - |
| 16-15-427-037-0000 | 4112 W ROOSEVELT RD | Owned by City - | C1-2 | 24 NORTH LAWNDALE | Unverified | |
| 16-23-127-017-0000 | 1545 S RIDGEWAY AVE | Owned by City - | RT-4 | 24 NORTH LAWNDALE | Unverified | - |
| 16-23-314-025-0000 | 1901 S LAWNDALE AVE | Owned by City - | RT-4 | 24 NORTH LAWNDALE | Unverified | _ |
| 16-23-128-008-0000 | 1523 S LAWNDALE AVE | Owned by City - | RT-4 | 24 NORTH LAWNDALE | Unverified | |
| 16-23-128-031-0000 | 1542 S MILLARD AVE | Owned by City - | RT-4 | 24 NORTH LAWNDALE | Unverified | |
| | | | | | | |
| 16-23-425-017-0000 | 2143 S HOMAN AVE | Owned by City - | RT-4 | 24 SOUTH LAWNDALE | Unverified | |
| 16-23-426-013-0000 | 2131 S CHRISTIANA AVE | Owned by City - | RT-4 | 24 SOUTH LAWNDALE | Verified | 10/1/1975 - |
| 16-23-317-004-0000 | 2109 S PULASKI RD | Owned by City - | B3-2 | 24 NORTH LAWNDALE | Unverified | - |
| 16-24-304-034-0000 | 2016 S ALBANY AVE | Owned by City - | C1-2 | 24 NORTH LAWNDALE | Unverified | - |
| 16-24-304-021-0000 | 1904 S ALBANY AVE | Owned by City - | RT-4 | 24 NORTH LAWNDALE | Verified | 2/3/1998 - |
| 16-23-310-019-0000 | 1859 S SPRINGFIELD AVE | Owned by City - | RT-4 | 24 NORTH LAWNDALE | Verified | 4/27/1976 - |
| 16-24-305-002-0000 | 3057 W 19TH ST | Owned by City - | RM-5 | 24 SOUTH LAWNDALE | Unverified | _ |
| 16-23-311-021-0000 | 1853 S AVERS AVE | Owned by City - | RT-4 | 24 NORTH LAWNDALE | Unverified | - |
| 16-24-301-059-0000 | 3150 W 19TH ST | Owned by City - | B3-2 | 24 NORTH LAWNDALE | Unverified | |
| | | | C1-2 | | Unverified | |
| 16-23-308-002-0000 | 1803 S PULASKI RD | Owned by City - | | 24 NORTH LAWNDALE | | - |
| 16-23-315-061-0000 | 1808 S CENTRAL PARK AVE | Owned by City - | RT-4 | 24 NORTH LAWNDALE | Unverified | - |
| 16-23-308-020-0000 | 1800 S HARDING AVE | Owned by City - | RT-4 | 24 NORTH LAWNDALE | Unverified | - |
| 16-15-425-013-0000 | 4328 W ROOSEVELT RD | Owned by City - | PD 1352 | 24 NORTH LAWNDALE | Unverified | - |
| 16-15-415-015-0000 | 1127 S KOSTNER AVE | Owned by City - | PD 1352 | 24 NORTH LAWNDALE | Unverified | |
| 16-15-415-020-0000 | 4346 W GRENSHAW ST | Owned by City - | PD 1352 | 24 NORTH LAWNDALE | Unverified | - |
| 16-15-416-015-0000 | 4219 W ARTHINGTON ST | Owned by City - | M1-2 | 24 WEST GARFIELD PARK | Unverified | - |
| 16-24-104-013-0000 | 3144 W 15TH ST | Owned by City - | RM-5 | 24 NORTH LAWNDALE | Unverified | |
| | | | | | Unverified | |
| 16-23-400-061-0000 | 1644 S DRAKE AVE | Owned by City - | RT-4 | 24 NORTH LAWNDALE | | - |
| 16-23-117-006-0000 | 1419 S AVERS AVE | Owned by City - | RT-4 | 24 NORTH LAWNDALE | Unverified | - |
| 16-23-304-004-0000 | 1613 S HAMLIN AVE | Owned by City - | RT-4 | 24 NORTH LAWNDALE | Unverified | - |
| 16-24-301-004-0000 | 3153 W OGDEN AVE | Owned by City - | B3-2 | 24 NORTH LAWNDALE | Unverified | - |
| 16-23-402-032-0000 | 1630 S TRUMBULL AVE | Owned by City - | RT-4 | 24 NORTH LAWNDALE | Unverified | - |
| 16-23-305-025-0000 | 1612 S LAWNDALE AVE | Owned by City - | RT-4 | 24 NORTH LAWNDALE | Unverified | - |
| 16-23-226-004-0000 | 1311 S HOMAN AVE | Owned by City - | RT-4 | 24 NORTH LAWNDALE | Partially Verified | |
| 16-23-227-001-0000 | 1503 S CHRISTIANA AVE | Owned by City - | RT-4 | 24 NORTH LAWNDALE | Partially Verified | |
| | | | | | | - |
| 16-23-221-019-0000 | 1447 S SAWYER AVE | Owned by City - | RT-4 | 24 NORTH LAWNDALE | Partially Verified | - |
| 16-23-221-016-0000 | 1435 S SAWYER AVE | Owned by City - | RT-4 | 24 NORTH LAWNDALE | Partially Verified | - |
| 16-23-219-002-0000 | 3319 W DOUGLAS BLVD | Owned by City - | RT-4 | 24 NORTH LAWNDALE | Partially Verified | - |
| 16-23-106-022-0000 | 1247 S MILLARD AVE | Owned by City - | RT-4 | 24 NORTH LAWNDALE | Partially Verified | - |
| 16-23-323-019-0000 | 3832 W CERMAK RD | Owned by City - | RT-4 | 24 NORTH LAWNDALE | Partially Verified | - |
| 16-24-305-001-0000 | 3059 W 19TH ST | Owned by City - | RM-5 | 24 SOUTH LAWNDALE | Verified | 10/23/1973 - |
| 16-23-411-008-0000 | 3356 W 19TH ST | Owned by City - | RT-4 | 24 NORTH LAWNDALE | Partially Verified | |
| 16-23-406-018-0000 | 1604 S SAWYER AVE | Owned by City - | B3-2 | 24 NORTH LAWNDALE | Partially Verified | |
| | | | D3-2 | | Partially verified | |
| | | | | | | |
| 16-23-208-018-0000 | 3544 W DOUGLAS BLVD | Owned by City - | RT-4 | 24 NORTH LAWNDALE | Verified | 12/8/2011 - |
| 16-23-208-018-0000 16-22-213-016-0000 | | | RT-4 RT-4 | | Verified Verified | 12/8/2011 - 5/28/1998 - |
| | 3544 W DOUGLAS BLVD | Owned by City - | | 24 NORTH LAWNDALE | | |
| 16-22-213-016-0000 | 3544 W DOUGLAS BLVD 1338 S KARLOV AVE | Owned by City - Owned by City - | RT-4 | 24 NORTH LAWNDALE 24 NORTH LAWNDALE | Verified | 5/28/1998 - |
| 16-22-213-016-0000 16-14-401-033-0000 16-23-104-020-0000 | 3544 W DOUGLAS BLVD 1338 S KARLOV AVE 3412 W FLOURNOY ST | Owned by City - Owned by City - Owned by City - Owned by City - | RT-4 RT-4 | 24 NORTH LAWNDALE 24 NORTH LAWNDALE 24 EAST GARFIELD PARK 24 NORTH LAWNDALE | Verified Verified Verified | 5/28/1998 - 11/14/1989 - 11/21/2001 - |
| 16-22-213-016-0000 16-14-401-033-0000 16-23-104-020-0000 16-23-306-004-0000 | 3544 W DOUGLAS BLVD 1338 S KARLOV AVE 3412 W FLOURNOY ST 1216 S LAWNDALE AVE 1611 S LAWNDALE AVE | Owned by City - | RT-4 RT-4 RT-4 RT-4 | 24 NORTH LAWNDALE 24 NORTH LAWNDALE 24 EAST GARFIELD PARK 24 NORTH LAWNDALE 24 NORTH LAWNDALE | Verified Verified Verified Verified | 5/28/1998 - 11/14/1989 - |
| 16-22-213-016-0000 16-14-401-033-0000 16-23-104-020-0000 16-23-306-004-0000 16-23-120-007-0000 | 3544 W DOUGLAS BLVD 1338 S KARLOV AVE 3412 W FLOURNOY ST 1216 S LAWNDALE AVE 1611 S LAWNDALE AVE 3637 W DOUGLAS BLVD | Owned by City - | RT-4 RT-4 RT-4 RT-4 RT-4 | 24 NORTH LAWNDALE 24 NORTH LAWNDALE 24 EAST GARFIELD PARK 24 NORTH LAWNDALE 24 NORTH LAWNDALE 24 NORTH LAWNDALE | Verified Verified Verified Verified Partially Verified | 5/28/1998 - 11/14/1989 - 11/21/2001 - 3/31/1977 - |
| 16-22-213-016-0000 16-14-401-033-0000 16-23-104-020-0000 16-23-306-004-0000 16-23-120-007-0000 16-23-100-030-0000 | 3544 W DOUGLAS BLVD 1338 S KARLOV AVE 3412 W FLOURNOY ST 1216 S LAWNDALE AVE 1611 S LAWNDALE AVE 3637 W DOUGLAS BLVD 1234 S HARDING AVE | Owned by City - | RT-4 RT-4 RT-4 RT-4 RT-4 | 24 NORTH LAWNDALE 24 NORTH LAWNDALE 24 EAST GARFIELD PARK 24 NORTH LAWNDALE | Verified Verified Verified Verified Partially Verified Verified | 5/28/1998 - 11/14/1989 - 11/21/2001 - 3/31/1977 - - 9/22/2000 - |
| 16-22-213-016-0000 16-14-401-03-0000 16-23-104-020-0000 16-23-306-004-0000 16-23-120-007-0000 16-23-120-030-0000 16-22-227-006-0000 | 3544 W DOUGLAS BLVD 1338 S KARLOV AVE 3412 W FLOURNOY ST 1216 S LAWNDALE AVE 1611 S LAWNDALE AVE 3637 W DOUGLAS BLVD 1234 S HARDING AVE 1511 S KEELER AVE | Owned by City | RT-4 RT-4 RT-4 RT-4 RT-4 RT-4 | 24 NORTH LAWNDALE 24 NORTH LAWNDALE 24 EAST GAFFIELD PARK 24 NORTH LAWNDALE | Verified Verified Verified Verified Partially Verified Verified Partially Verified | 5/28/1998 - 11/14/1989 - 11/21/2001 - 3/31/1977 - |
| 16-22-213-016-0000 16-14-401-033-0000 16-23-104-020-0000 16-23-306-004-0000 16-23-120-007-0000 16-23-100-030-0000 16-22-227-006-0000 16-23-101-003-0000 | 3544 W DOUGLAS BLVD 1338 S KARLOV AVE 3412 W FLOURNOY ST 1216 S LAWNDALE AVE 1611 S LAWNDALE AVE 3637 W DOUGLAS BLVD 1234 S HARDING AVE 1511 S KEELER AVE 3921 W ROOSEVELT RD | Owned by City - | RT-4 RT-4 RT-4 RT-4 RT-4 RT-4 RT-4 B3-2 | 24 NORTH LAWNDALE 24 NORTH LAWNDALE 24 EAST GARFIELD PARK 24 NORTH LAWNDALE | Verified Verified Verified Verified Partially Verified Verified Partially Verified Uverified | 5/28/1998 - 11/14/1989 - 11/21/2001 - 3/31/1977 - - 9/22/2000 - |
| 16-22-213-016-0000 16-14-401-033-0000 16-23-104-020-0000 16-23-306-004-0000 16-23-120-007-0000 16-23-100-030-0000 16-22-227-006-0000 16-22-101-003-0000 16-22-020-045-0000 | 3544 W DOUGLAS BLVD 1338 S KARLOV AVE 3412 W FLOURNOY ST 1216 S LAWNDALE AVE 1611 S LAWNDALE AVE 3637 W DOUGLAS BLVD 1234 S HARDING AVE 1511 S KEELER AVE 3921 W ROOSEVELT RD 4257 W ROOSEVELT RD | Owned by City | RT-4 RT-4 RT-4 RT-4 RT-4 RT-4 RT-4 B3-2 C1-2 | 24 NORTH LAWNDALE 24 NORTH LAWNDALE 24 EAST GARFIELD PARK 24 NORTH LAWNDALE | Verified Verified Verified Verified Partially Verified Verified Partially Verified Unverified Unverified Unverified | 5/28/1998 - 11/14/1989 - 11/21/2001 - 3/31/1977 - - 9/22/2000 - |
| 16-22-213-016-0000 16-14-401-033-0000 16-23-104-020-0000 16-23-306-004-0000 16-23-120-007-0000 16-23-100-030-0000 16-22-227-006-0000 16-23-101-003-0000 | 3544 W DOUGLAS BLVD 1338 S KARLOV AVE 3412 W FLOURNOY ST 1216 S LAWNDALE AVE 1611 S LAWNDALE AVE 3637 W DOUGLAS BLVD 1234 S HARDING AVE 1511 S KEELER AVE 3921 W ROOSEVELT RD | Owned by City - | RT-4 RT-4 RT-4 RT-4 RT-4 RT-4 RT-4 B3-2 | 24 NORTH LAWNDALE 24 NORTH LAWNDALE 24 EAST GARFIELD PARK 24 NORTH LAWNDALE | Verified Verified Verified Verified Partially Verified Verified Partially Verified Uverified | 5/28/1998 - 11/14/1989 - 11/21/2001 - 3/31/1977 - - 9/22/2000 - |
| 16-22-213-016-0000 16-14-401-033-0000 16-23-104-020-0000 16-23-306-004-0000 16-23-120-007-0000 16-23-100-030-0000 16-22-227-006-0000 16-22-101-003-0000 16-22-020-045-0000 | 3544 W DOUGLAS BLVD 1338 S KARLOV AVE 3412 W FLOURNOY ST 1216 S LAWNDALE AVE 1611 S LAWNDALE AVE 3637 W DOUGLAS BLVD 1234 S HARDING AVE 1511 S KEELER AVE 3921 W ROOSEVELT RD 4257 W ROOSEVELT RD | Owned by City | RT-4 RT-4 RT-4 RT-4 RT-4 RT-4 RT-4 B3-2 C1-2 | 24 NORTH LAWNDALE 24 NORTH LAWNDALE 24 EAST GARFIELD PARK 24 NORTH LAWNDALE | Verified Verified Verified Verified Partially Verified Verified Partially Verified Unverified Unverified Unverified | 5/28/1998 - 11/14/1989 - 11/21/2001 - 3/31/1977 - - 9/22/2000 - |
| 16-22-213-016-0000 16-14-401-033-0000 16-23-104-020-0000 16-23-306-004-0000 16-23-120-007-0000 16-23-120-0030-0000 16-22-227-006-0000 16-23-101-003-0000 16-22-045-0000 16-14-408-003-0000 | 3544 W DOUGLAS BLVD 1338 S KARLOV AVE 3412 W FLOURNOY ST 1216 S LAWNDALE AVE 1611 S LAWNDALE AVE 3637 W DOUGLAS BLVD 1234 S HARDING AVE 1511 S KEELER AVE 3921 W ROOSEVELT RD 4257 W ROOSEVELT RD 3551 W LEXINGTON ST | Owned by City | RT-4 RT-4 RT-4 RT-4 RT-4 RT-4 RT-4 B3-2 C1-2 RT-4 | 24 NORTH LAWNDALE 24 NORTH LAWNDALE 24 EAST GARFIELD PARK 24 NORTH LAWNDALE 24 RORTH LAWNDALE 24 EAST GARFIELD PARK | Verified Verified Verified Verified Partially Verified Verified Partially Verified Unverified Unverified Unverified | 5/28/1998 - 11/14/1989 - 11/21/2001 - 3/31/1977 - - 9/22/2000 - |
| 16-22-213-016-0000 16-14-401-033-0000 16-23-104-020-0000 16-23-306-004-0000 16-23-100-030-0000 16-22-100-030-0000 16-22-227-006-0000 16-22-101-003-0000 16-12-408-003-0000 16-15-413-000000 16-15-413-000000 | 3544 W DOUGLAS BLVD 1338 S KARLOV AVE 3412 W FLOURNOY ST 1216 S LAWNDALE AVE 1611 S LAWNDALE AVE 1637 W DOUGLAS BLVD 1234 S HARDING AVE 1511 S KEELER AVE 3921 W ROOSEVELT RD 3551 W LEXINGTON ST 720 S KARLOV AVE 733 S KARLOV AVE | Owned by City | RT-4 RT-4 RT-4 RT-4 RT-4 RT-4 RT-4 RT-2 RT-2 RT-4 RT-2 RT-2 RT-4 RS-3 RS-3 | 24 NORTH LAWNDALE 24 NORTH LAWNDALE 24 RAST GARFIELD PARK 24 NORTH LAWNDALE 24 RORTH LAWNDALE 24 EAST GARFIELD PARK 24 WEST GARFIELD PARK 24 WEST GARFIELD PARK | Verified Verified Verified Verified Verified Partially Verified Verified Partially Verified Unverified Unverified Unverified Unverified Unverified Unverified Unverified | 5/28/1998 - 11/14/1989 - 11/21/2001 - 3/31/1977 - - 9/22/2000 - |
| 16-22-213-016-0000 16-14-401-033-0000 16-23-104-020-0000 16-23-306-004-0000 16-23-120-007-0000 16-23-120-007-0000 16-23-101-003-0000 16-22-227-006-0000 16-14-408-003-0000 16-15-411-030-0000 16-15-411-030-0000 16-15-411-030-0000 16-15-411-030-0000 | 3544 W DOUGLAS BLVD 1338 S KARLOV AVE 3412 W FLOURNOY ST 1216 S LAWNDALE AVE 1611 S LAWNDALE AVE 16317 W DOUGLAS BLVD 1234 S HARDING AVE 1511 S KEELER AVE 3921 W ROOSEVELT RD 4257 W ROOSEVELT RD 3551 W LEXINGTON ST 720 S KARLOV AVE 1409 S KILBOURN AVE | Owned by City | RT-4 RT-4 RT-4 RT-4 RT-4 RT-4 RT-4 RT-4 | 24 NORTH LAWNDALE 24 NORTH LAWNDALE 24 PAST GARFIELD PARK 24 NORTH LAWNDALE 24 RORTH LAWNDALE 24 FAST GARFIELD PARK 24 WEST GARFIELD PARK 24 WEST GARFIELD PARK 24 WEST GARFIELD PARK 24 NORTH LAWNDALE | Verified Verified Verified Verified Partially Verified Partially Verified Unverified | 5/28/1998 - 11/14/1989 - 11/21/2001 - 3/31/1977 - - 9/22/2000 - |
| 16-22-213-016-0000 16-14-401-033-0000 16-23-104-020-0000 16-23-306-004-0000 16-23-120-007-0000 16-23-120-0000 16-22-27-006-0000 16-22-227-006-0000 16-22-202-045-0000 16-15-411-030-0000 16-15-413-006-0000 16-22-203-003-0000 16-22-203-003-0000 | 3544 W DOUGLAS BLVD 1338 S KARLOV AVE 3412 W FLOURNOY ST 1216 S LAWNDALE AVE 1611 S LAWNDALE AVE 1637 W DOUGLAS BLVD 1234 S HARDING AVE 1511 S KEELER AVE 3921 W ROOSEVELT RD 4257 W ROOSEVELT RD 3551 W LEXINGTON ST 720 S KARLOV AVE 733 S KARLOV AVE 1409 S KILBOURN AVE 1254 S KEELER AVE | Owned by City | RT-4 RT-4 RT-4 RT-4 RT-4 RT-4 RT-4 RT-4 | 24 NORTH LAWNDALE 24 NORTH LAWNDALE 24 FAST GARFIELD PARK 24 NORTH LAWNDALE 24 FAST GARFIELD PARK 24 WEST GARFIELD PARK 24 WEST GARFIELD PARK 24 NORTH LAWNDALE 24 NORTH LAWNDALE 24 NORTH LAWNDALE | Verified Verified Verified Verified Verified Partially Verified Partially Verified Unverified | 5/28/1998 - 11/14/1989 - 11/21/2001 - 3/31/1977 - - 9/22/2000 - |
| 16-22-213-016-0000 16-14-401-033-0000 16-23-104-020-0000 16-23-306-004-0000 16-23-120-007-0000 16-23-100-030-0000 16-22-101-003-00000 16-22-101-003-00000 16-15-411-030-00000 16-15-411-030-00000 16-15-411-030-00000 16-15-413-006-00000 16-22-109-003-00000 16-22-109-003-00000 16-22-203-040-00000 16-22-203-040-000000 | 3544 W DOUGLAS BLVD 1338 S KARLOV AVE 3412 W FLOURNOY ST 1216 S LAWNDALE AVE 1611 S LAWNDALE AVE 1637 W DOUGLAS BLVD 1234 S HARDING AVE 1511 S KEELER AVE 3921 W ROOSEVELT RD 3551 W LEXINGTON ST 720 S KARLOV AVE 733 S KARLOV AVE 1409 S KILBOURN AVE 1254 S KEELER AVE | Owned by City | RT-4 RT-4 RT-4 RT-4 RT-4 RT-4 RT-4 B3-2 C1-2 RT-4 RS-3 RS-3 RT-4 RT-4 | 24 NORTH LAWNDALE 24 NORTH LAWNDALE 24 RAST GARFIELD PARK 24 NORTH LAWNDALE 24 RORTH LAWNDALE 24 EAST GARFIELD PARK 24 WEST GARFIELD PARK 24 WEST GARFIELD PARK 24 NORTH LAWNDALE 24 NORTH LAWNDALE 24 NORTH LAWNDALE 24 NORTH LAWNDALE | Verified Verified Verified Verified Verified Partially Verified Verified Partially Verified Unverified | 5/28/1988 - 11/14/1989 - 11/21/2001 - 3/31/1977 9/22/2000 - 11/9/1989 |
| 16-22-213-016-0000 16-14-401-033-0000 16-23-104-020-0000 16-23-306-004-0000 16-23-120-007-0000 16-23-120-007-0000 16-23-101-003-0000 16-22-227-006-0000 16-14-408-003-0000 16-15-411-030-0000 16-15-411-030-0000 16-12-203-0000 16-22-203-00000 16-22-109-003-0000 16-22-109-003-0000 16-22-109-003-0000 16-22-109-003-0000 16-22-109-003-0000 16-22-109-003-0000 16-22-109-003-0000 16-22-109-003-0000 16-22-109-003-0000 | 3544 W DOUGLAS BLVD 1338 S KARLOV AVE 3412 W FLOURNOY ST 1216 S LAWNDALE AVE 1611 S LAWNDALE AVE 1611 S LAWNDALE AVE 1637 W DOUGLAS BLVD 1234 S HARDING AVE 1511 S KEELER AVE 3921 W ROOSEVELT RD 4257 W ROOSEVELT RD 3551 W LEXINGTON ST 720 S KARLOV AVE 1409 S KILBOURN AVE 1254 S KEELER AVE 1295 K RAILOV AVE 1219 S KARLOV AVE 1219 S KARLOV AVE | Owned by City | RT-4 RT-4 RT-4 RT-4 RT-4 RT-4 RT-4 B3-2 C1-2 RT-4 RS-3 RS-3 RT-4 RT-4 RT-4 RT-4 RT-4 RT-4 | 24 NORTH LAWNDALE 24 NORTH LAWNDALE 24 RAST GARFIELD PARK 24 NORTH LAWNDALE 24 EAST GARFIELD PARK 24 WEST GARFIELD PARK 24 WEST GARFIELD PARK 24 NORTH LAWNDALE | Verified Verified Verified Verified Verified Partially Verified Unverified Verified Verified | 5/28/1998 - 11/14/1989 - 11/21/2001 - 3/31/1977 - - 9/22/2000 - |
| 16-22-213-016-0000 16-14-401-03-0000 16-23-306-004-0000 16-23-306-004-0000 16-23-120-007-0000 16-23-120-007-0000 16-23-101-003-0000 16-22-227-006-0000 16-13-411-030-0000 16-15-411-030-0000 16-15-411-030-0000 16-15-411-030-0000 16-22-203-040-0000 16-22-203-040-0000 16-22-203-040-0000 16-22-101-11-00000 16-23-00000000000000000000000000000000000 | 3544 W DOUGLAS BLVD 1338 S KARLOV AVE 3412 W FLOURNOY ST 1216 S LAWNDALE AVE 1611 S LAWNDALE AVE 1611 S LAWNDALE AVE 1611 S LAWNDALE AVE 1637 W DOUGLAS BLVD 1234 S HARDING AVE 1511 S KEELER AVE 3921 W ROOSEVELT RD 4257 W ROOSEVELT RD 3551 W LEXINGTON ST 720 S KARLOV AVE 733 S KARLOV AVE 1249 S KILBOURN AVE 1254 S KEELER AVE 1219 S KARLOV AVE 1217 S TROY ST 4709 W HARRISON ST | Owned by City | RT-4 RT-4 RT-4 RT-4 RT-4 RT-4 B3-2 C1-2 RT-4 RS-3 RS-3 RS-3 RT-4 RT-4 RT-4 RM-5 M1-2 | 24 NORTH LAWNDALE 24 NORTH LAWNDALE 24 FAST GARFIELD PARK 24 NORTH LAWNDALE 24 FAST GARFIELD PARK 24 WEST GARFIELD PARK 24 WEST GARFIELD PARK 24 WEST GARFIELD PARK 24 NORTH LAWNDALE | Verified Verified Verified Verified Verified Partially Verified Partially Verified Unverified | 5/28/1988 - 11/14/1989 - 11/21/2001 - 3/31/1977 9/22/2000 - 11/9/1989 |
| 16-22-213-016-0000 16-14-401-033-0000 16-23-104-020-0000 16-23-306-004-0000 16-23-120-007-0000 16-23-120-007-0000 16-23-101-003-0000 16-22-227-006-0000 16-14-408-003-0000 16-15-411-030-0000 16-15-411-030-0000 16-12-203-0000 16-22-203-00000 16-22-109-003-0000 16-22-109-003-0000 16-22-109-003-0000 16-22-109-003-0000 16-22-109-003-0000 16-22-109-003-0000 16-22-109-003-0000 16-22-109-003-0000 16-22-109-003-0000 | 3544 W DOUGLAS BLVD 1338 S KARLOV AVE 3412 W FLOURNOY ST 1216 S LAWNDALE AVE 1611 S LAWNDALE AVE 1611 S LAWNDALE AVE 1637 W DOUGLAS BLVD 1234 S HARDING AVE 1511 S KEELER AVE 3921 W ROOSEVELT RD 4257 W ROOSEVELT RD 3551 W LEXINGTON ST 720 S KARLOV AVE 1409 S KILBOURN AVE 1254 S KEELER AVE 1295 K RAILOV AVE 1219 S KARLOV AVE 1219 S KARLOV AVE | Owned by City | RT-4 RT-4 RT-4 RT-4 RT-4 RT-4 RT-4 B3-2 C1-2 RT-4 RS-3 RS-3 RT-4 RT-4 RT-4 RT-4 RT-4 RT-4 | 24 NORTH LAWNDALE 24 NORTH LAWNDALE 24 RAST GARFIELD PARK 24 NORTH LAWNDALE 24 EAST GARFIELD PARK 24 WEST GARFIELD PARK 24 WEST GARFIELD PARK 24 NORTH LAWNDALE | Verified Verified Verified Verified Verified Partially Verified Verified Partially Verified Unverified Unverified Unverified Unverified Unverified Unverified Unverified Unverified Unverified Verified Verified | 5/28/1988 - 11/14/1989 - 11/21/2001 - 3/31/1977 9/22/2000 - 11/9/1989 |
| 16-22-213-016-0000 16-14-401-03-0000 16-23-306-004-0000 16-23-306-004-0000 16-23-120-007-0000 16-23-120-007-0000 16-23-101-003-0000 16-22-227-006-0000 16-13-411-030-0000 16-15-411-030-0000 16-15-411-030-0000 16-15-411-030-0000 16-22-203-040-0000 16-22-203-040-0000 16-22-203-040-0000 16-22-101-11-00000 16-23-00000000000000000000000000000000000 | 3544 W DOUGLAS BLVD 1338 S KARLOV AVE 3412 W FLOURNOY ST 1216 S LAWNDALE AVE 1611 S LAWNDALE AVE 1611 S LAWNDALE AVE 1611 S LAWNDALE AVE 1637 W DOUGLAS BLVD 1234 S HARDING AVE 1511 S KEELER AVE 3921 W ROOSEVELT RD 4257 W ROOSEVELT RD 3551 W LEXINGTON ST 720 S KARLOV AVE 733 S KARLOV AVE 1249 S KILBOURN AVE 1254 S KEELER AVE 1219 S KARLOV AVE 1217 S TROY ST 4709 W HARRISON ST | Owned by City | RT-4 RT-4 RT-4 RT-4 RT-4 RT-4 B3-2 C1-2 RT-4 RS-3 RS-3 RS-3 RT-4 RT-4 RT-4 RM-5 M1-2 | 24 NORTH LAWNDALE 24 NORTH LAWNDALE 24 RAST GARFIELD PARK 24 NORTH LAWNDALE 24 RAST GARFIELD PARK 24 WEST GARFIELD PARK 24 WEST GARFIELD PARK 24 NORTH LAWNDALE 24 AUSTIN 24 AUSTIN 24 AUSTIN 24 NORTH LAWNDALE | Verified Verified Verified Verified Verified Partially Verified Partially Verified Unverified | 5/28/1988 - 11/14/1989 - 11/21/2001 - 3/31/1977 9/22/2000 - 11/9/1989 |
| 16-22-213-016-0000 16-14-401-033-0000 16-23-104-020-0000 16-23-306-004-0000 16-23-120-007-0000 16-23-100-030-0000 16-22-101-003-00000 16-22-101-003-00000 16-15-411-030-00000 16-15-411-030-00000 16-15-411-030-00000 16-15-411-001-00000 16-22-109-003-00000 16-22-109-003-00000 16-22-109-003-00000 16-22-109-003-00000 16-22-109-003-00000 16-22-109-003-00000 16-21-300-00000000000000000000000000000000 | 3544 W DOUGLAS BLVD 1338 S KARLOV AVE 3412 W FLOURNOY ST 1216 S LAWNDALE AVE 1611 S LAWNDALE AVE 1611 S LAWNDALE AVE 1637 W DOUGLAS BLVD 1234 S HARDING AVE 1511 S KEELER AVE 3921 W ROOSEVELT RD 3551 W LEXINGTON ST 720 S KARLOV AVE 733 S KARLOV AVE 1409 S KILBOURN AVE 1254 S KEELER AVE 1219 S KARLOV AVE 1217 S TROY ST 4709 W HARRISON ST 4709 W HARRISON ST 4708 W FLOURNOY ST | Owned by City | RT-4 RT-4 RT-4 RT-4 RT-4 RT-4 RT-4 RT-4 | 24 NORTH LAWNDALE 24 NORTH LAWNDALE 24 RAST GARFIELD PARK 24 NORTH LAWNDALE 24 WEST GARFIELD PARK 24 WEST GARFIELD PARK 24 WEST GARFIELD PARK 24 NORTH LAWNDALE 24 AUSTIN 24 AUSTIN | Verified Verified Verified Verified Verified Partially Verified Partially Verified Unverified | 5/28/1988 - 11/14/1989 - 11/21/2001 - 3/31/1977 9/22/2000 - 11/9/1989 |
| 16-22-213-016-0000 16-14-401-033-0000 16-23-104-020-0000 16-23-306-004-0000 16-23-120-007-0000 16-23-120-007-0000 16-23-101-003-0000 16-22-227-006-0000 16-14-408-003-0000 16-15-411-030-0000 16-15-411-030-0000 16-12-203-0000 16-15-411-000000 16-15-15-13-006-0000 16-22-109-003-0000 16-22-109-003-0000 16-23-006-007-0000 16-23-006-007-0000 16-24-101-011-0000 16-15-300-034-0000 16-15-300-034-0000 16-22-07-009-0000 | 3544 W DOUGLAS BLVD 1338 S KARLOV AVE 3412 W FLOURNOY ST 1216 S LAWNDALE AVE 1611 S LAWNDALE AVE 1637 W DOUGLAS BLVD 1234 S HARDING AVE 1511 S KEELER AVE 3921 W ROOSEVELT RD 4257 W ROOSEVELT RD 4257 W ROOSEVELT RD 5515 W EKINGTON ST 720 S KARLOV AVE 733 S KARLOV AVE 1249 S KIRBOURN AVE 1254 S KEELER AVE 1219 S KARLOV AVE 1219 S KARLOV AVE 1217 S TROY ST 4709 W HARRISON ST 4708 W HARRISON ST 4708 W FLOURNOY ST 1604 S PULASKI RD | Owned by City | RT-4 RT-4 RT-4 RT-4 RT-4 RT-4 B3-2 C1-2 RT-4 RS-3 RS-3 RT-4 RT-4 RT-4 RT-4 RT-4 RT-5 M1-2 M1-2 B3-2 | 24 NORTH LAWNDALE 24 NORTH LAWNDALE 24 RAST GARFIELD PARK 24 NORTH LAWNDALE 24 RAST GARFIELD PARK 24 WEST GARFIELD PARK 24 WEST GARFIELD PARK 24 NORTH LAWNDALE 24 AUSTIN 24 AUSTIN 24 AUSTIN 24 NORTH LAWNDALE | Verified Verified Verified Verified Verified Partially Verified Partially Verified Unverified | 5/28/1988 - 11/14/1989 - 11/21/2001 - 3/31/1977 9/22/2000 - 11/9/1989 |
| 16-22-213-016-0000 16-14-401-033-0000 16-23-104-020-0000 16-23-306-004-0000 16-23-120-007-0000 16-23-120-007-0000 16-23-101-003-00000 16-23-101-003-00000 16-23-101-003-00000 16-13-411-030-00000 16-15-411-030-00000 16-15-411-0000000 16-22-109-003-00000 16-22-203-040-00000 16-22-203-040-00000 16-22-203-040-00000 16-22-203-040-00000 16-22-203-040-00000 16-23-300-031-000000 16-15-300-031-0000000000000000000000000000 | 3544 W DOUGLAS BLVD 1338 S KARLOV AVE 3412 W FLOURNOY ST 1216 S LAWNDALE AVE 1611 S LAWNDALE AVE 1611 S LAWNDALE AVE 1637 W DOUGLAS BLVD 1234 S HARDING AVE 1511 S KEELER AVE 3921 W ROOSEVELT RD 3551 W LEXINGTON ST 720 S KARLOV AVE 733 S KARLOV AVE 1409 S KILBOURN AVE 1245 S KEELER AVE 1219 S KARLOV AVE 1217 S TROY ST 4709 W HARRISON ST 4708 W FLOURNOY ST 1604 S PULASKI RD 3947 W ROOSEVELT RD 3853 W FLOURNOY ST | Owned by City | RT-4 RT-4 RT-4 RT-4 RT-4 RT-4 RT-4 RT-4 | 24 NORTH LAWNDALE 24 NORTH LAWNDALE 24 RAST GARFIELD PARK 24 NORTH LAWNDALE 24 WEST GARFIELD PARK 24 WEST GARFIELD PARK 24 WEST GARFIELD PARK 24 NORTH LAWNDALE 24 NORTH LAWNDALE 24 NORTH LAWNDALE 24 NORTH LAWNDALE 24 AUSTIN 24 AUSTIN 24 AUSTIN 24 NORTH LAWNDALE 24 WEST GARFIELD PARK | Verified Verified Verified Verified Verified Verified Partially Verified Unverified | 5/28/1988 - 11/14/1989 - 11/21/2001 - 3/31/1977 9/22/2000 - 11/9/1989 |
| 16-22-213-016-0000 16-14-401-033-0000 16-23-104-020-0000 16-23-306-004-0000 16-23-120-007-0000 16-23-120-007-0000 16-23-101-003-0000 16-22-227-006-0000 16-13-408-003-0000 16-15-411-030-0000 16-15-411-030-0000 16-15-411-030-0000 16-22-203-0000 16-22-203-0000 16-23-101-0000 16-23-101-0000 16-23-101-0000 16-23-100-00000 16-23-100-0000 16-23-100-0000 16-23-100-00000 16-23-100-00000 16-23-100-005-00000 16-23-100-005-00000 16-23-100-005-00000 16-23-100-005-00000 16-23-100-005-00000 16-23-100-005-00000 16-23-100-005-00000 | 3544 W DOUGLAS BLVD 1338 S KARLOV AVE 3412 W FLOURNOY ST 1216 S LAWNDALE AVE 1611 S LAWNDALE AVE 1637 W DOUGLAS BLVD 1234 S HARDING AVE 1511 S KEELER AVE 3921 W ROOSEVELT RD 4257 W ROOSEVELT RD 4257 W ROOSEVELT RD 4258 W ROOSEVELT RD 4258 W ROOSEVELT RD 4258 W ROOSEVELT RD 4259 W ROOSEVELT RD 4259 W ROOSEVELT RD 4251 W ROOSEVELT RD 4251 W ROOSEVELT RD 4252 S KARLOV AVE 1249 S KIRBOURN AVE 1254 S KEELER AVE 1219 S KARLOV AVE 1219 S KARLOV AVE 1219 S TROY ST 4709 W HARRISON ST 4708 W FLOURNOY ST 1604 S PULASKI RD 3947 W ROOSEVELT RD 3853 W FLOURNOY ST 1222 S AVERS AVE | Owned by City | RT-4 RT-4 RT-4 RT-4 RT-4 RT-4 B3-2 C1-2 RT-4 RS-3 RT-4 RT-4 RT-4 RT-4 RT-5 M1-2 B3-2 B3-2 RT-4 RT-4 | 24 NORTH LAWNDALE 24 NORTH LAWNDALE 24 RAST GARFIELD PARK 24 NORTH LAWNDALE 24 WEST GARFIELD PARK 24 WEST GARFIELD PARK 24 WEST GARFIELD PARK 24 NORTH LAWNDALE 24 WEST GARFIELD PARK 24 WEST GARFIELD PARK 24 WEST GARFIELD PARK 24 NORTH LAWNDALE | Verified Verified Verified Verified Verified Partially Verified Partially Verified Unverified | 5/28/1988 - 11/14/1989 - 11/21/2001 - 3/31/1977 9/22/2000 - 11/9/1989 |
| 16-22-213-016-0000 16-13-104-020-0000 16-23-306-004-0000 16-23-306-004-0000 16-23-120-007-0000 16-23-120-007-0000 16-22-227-006-0000 16-23-201-103-0000 16-13-413-006-0000 16-15-413-006-0000 16-15-413-006-0000 16-22-203-040-0000 16-22-203-040-0000 16-22-203-040-0000 16-22-206-007-0000 16-22-206-007-0000 16-15-300-030-0000 16-15-300-030-0000 16-15-300-030-0000 16-15-300-030-0000 16-15-300-030-0000 16-23-100-005-0000 16-23-100-005-0000 16-23-100-005-0000 16-23-100-005-0000 16-23-100-005-0000 16-23-100-005-0000 16-23-100-005-0000 16-23-100-005-0000 16-23-100-005-0000 16-23-100-005-0000 16-23-100-005-0000 16-23-100-005-0000 16-23-100-005-0000 16-23-100-005-0000 16-23-100-005-0000 16-23-100-005-0000 | 3544 W DOUGLAS BLVD 1338 S KARLOV AVE 3412 W FLOURNOY ST 1216 S LAWNDALE AVE 1611 S LAWNDALE AVE 1611 S LAWNDALE AVE 1613 S LOUGLAS BLVD 1234 S HARDING AVE 1511 S KEELER AVE 3921 W ROOSEVELT RD 3551 W LEXINGTON ST 720 S KARLOV AVE 1409 S KILBOURN AVE 1245 S KARLOV AVE 1217 S TROY ST 4709 W HARRISON ST 4709 W HARRISON ST 4709 W HARRISON ST 4709 W HARRISON ST 4708 W FLOURNOY ST 1604 S PULASKI RD 3853 W FLOURNOY ST 1222 S AVERS AVE 1224 S NOEPENDENCE BLVD | Owned by City | RT-4 RT-4 RT-4 RT-4 RT-4 RT-4 RT-4 RT-4 | 24 NORTH LAWNDALE 24 NORTH LAWNDALE 24 RAST GARFIELD PARK 24 NORTH LAWNDALE 24 PAST GARFIELD PARK 24 WEST GARFIELD PARK 24 WEST GARFIELD PARK 24 NORTH LAWNDALE | Verified Verified Verified Verified Verified Partially Verified Verified Partially Verified Unverified | 5/28/1988 - 11/14/1989 - 11/21/2001 - 3/31/1977 9/22/2000 - 11/9/1989 |
| 16-22-213-016-0000 16-14-401-033-0000 16-23-104-020-0000 16-23-306-004-0000 16-23-120-007-0000 16-23-120-007-0000 16-23-101-003-00000 16-23-101-003-00000 16-23-101-003-00000 16-13-411-030-0000 16-15-411-030-00000 16-15-411-030-00000 16-22-109-003-00000 16-22-109-003-00000 16-22-109-003-00000 16-22-203-040-00000 16-23-103-000000 16-23-103-00000000000000000000000000000000 | 3544 W DOUGLAS BLVD 1338 S KARLOV AVE 3412 W FLOURNOY ST 1216 S LAWNDALE AVE 1611 S LAWNDALE AVE 1611 S LAWNDALE AVE 1637 W DOUGLAS BLVD 1234 S HARDING AVE 1511 S KEELER AVE 3921 W ROOSEVELT RD 3551 W LEXINGTON ST 720 S KARLOV AVE 733 S KARLOV AVE 1409 S KILBOURN AVE 1245 S KEELER AVE 1219 S KARLOV AVE 1217 S TROY ST 4709 W HARRISON ST 4709 W HARRISON ST 4708 W FLOURNOY ST 1604 S PULASKI RD 3947 W ROOSEVELT RD 3853 W FLOURNOY ST 1222 S AVERS AVE 1245 S INDEOSEVELT RD 3853 W FLOURNOY ST 1222 S AVERS AVE | Owned by City | RT-4 RT-4 RT-4 RT-4 RT-4 RT-4 RT-4 RT-4 | 24 NORTH LAWNDALE 24 NORTH LAWNDALE 24 RAST GARFIELD PARK 24 NORTH LAWNDALE 24 WEST GARFIELD PARK 24 WEST GARFIELD PARK 24 WEST GARFIELD PARK 24 NORTH LAWNDALE 24 NORTH LAWNDALE 24 NORTH LAWNDALE 24 NORTH LAWNDALE 24 AUSTIN 24 AUSTIN 24 AUSTIN 24 NORTH LAWNDALE 24 WEST GARFIELD PARK 24 NORTH LAWNDALE | Verified Verified Verified Verified Verified Verified Partially Verified Unverified | 5/28/1988 - 11/14/1989 - 11/21/2001 - 3/31/1977 9/22/2000 - 11/9/1989 |
| 16-22-213-016-0000 16-14-401-033-0000 16-23-104-020-0000 16-23-306-004-0000 16-23-306-004-0000 16-23-120-007-0000 16-23-101-003-0000 16-22-227-006-0000 16-14-408-003-0000 16-15-411-030-0000 16-15-411-030-0000 16-15-411-030-0000 16-15-411-030-0000 16-22-109-003-0000 16-22-109-003-0000 16-22-109-003-0000 16-23-103-00000 16-23-103-00000 16-23-100-00000 16-23-100-00000 16-23-100-005-00000 16-23-100-005-00000 16-23-100-005-00000 16-23-100-005-00000 16-23-100-005-00000 16-23-100-005-00000 16-23-100-005-00000 16-23-100-005-00000 16-23-100-005-00000 16-23-100-005-00000 16-23-100-005-00000 16-23-100-005-00000 16-23-100-005-00000 16-23-100-005-00000 16-23-100-005-00000 16-23-100-005-00000 16-23-100-005-00000 16-23-100-005-00000 16-23-100-005-00000 16-23-100-005-000000 16-23-309-017-000000 | 3544 W DOUGLAS BLVD 1338 S KARLOV AVE 3412 W FLOURNOY ST 1216 S LAWNDALE AVE 1611 S LAWNDALE AVE 1637 W DOUGLAS BLVD 1234 S HARDING AVE 1511 S KEELER AVE 3921 W ROOSEVELT RD 4257 W ROOSEVELT RD 4257 W ROOSEVELT RD 4258 W ROOSEVELT RD 4258 W ROOSEVELT RD 4258 W ROOSEVELT RD 4258 W ROOSEVELT RD 4259 W ROOSEVELT RD 4258 W ROOSEVELT RD 4259 W ROOSEVELT RD 4258 KARLOV AVE 1254 S KARLOV AVE 1254 S KARLOV AVE 1219 S KARLOV AVE 1219 S KARLOV AVE 1219 S KARLOV ST 4709 W HARRISON ST 4708 W FLOURNOY ST 14708 W FLOURNOY ST 14708 W FLOURNOY ST 14708 W FLOURNOY ST 1222 S AVERS AVE 1245 S INDEPENDENCE BLVD 2111 S PULASKI RD 1847 S HARDING AVE | Owned by City | RT-4 RT-4 RT-4 RT-4 RT-4 RT-4 B3-2 CT-2 RT-4 RS-3 RT-4 RT-4 RT-5 M1-2 B3-2 B3-2 RT-4 RT-4 RT-4 RT-5 M1-2 RT-4 RT-4 RT-5 RT-4 RT-6 RT-7 RT-7 RT-7 RT-7 RT-7 RT-7 RT-7 RT-7 | 24 NORTH LAWNDALE 24 NORTH LAWNDALE 24 RAST GARFIELD PARK 24 NORTH LAWNDALE | Verified Verified Verified Verified Verified Partially Verified Partially Verified Unverified Verified Unverified | 5/28/1988 - 11/14/1989 - 11/21/2001 - 3/31/1977 9/22/2000 - 11/9/1989 |
| 16-22-213-016-0000 16-14-401-033-0000 16-23-104-020-0000 16-23-306-004-0000 16-23-120-007-0000 16-23-120-007-0000 16-23-101-003-00000 16-23-101-003-00000 16-23-101-003-00000 16-13-411-030-0000 16-15-411-030-00000 16-15-411-030-00000 16-22-109-003-00000 16-22-109-003-00000 16-22-109-003-00000 16-22-203-040-00000 16-23-103-000000 16-23-103-00000000000000000000000000000000 | 3544 W DOUGLAS BLVD 1338 S KARLOV AVE 3412 W FLOURNOY ST 1216 S LAWNDALE AVE 1611 S LAWNDALE AVE 1611 S LAWNDALE AVE 1637 W DOUGLAS BLVD 1234 S HARDING AVE 1511 S KEELER AVE 3921 W ROOSEVELT RD 3551 W LEXINGTON ST 720 S KARLOV AVE 733 S KARLOV AVE 1409 S KILBOURN AVE 1245 S KEELER AVE 1219 S KARLOV AVE 1217 S TROY ST 4709 W HARRISON ST 4709 W HARRISON ST 4708 W FLOURNOY ST 1604 S PULASKI RD 3947 W ROOSEVELT RD 3853 W FLOURNOY ST 1222 S AVERS AVE 1245 S INDEOSEVELT RD 3853 W FLOURNOY ST 1222 S AVERS AVE | Owned by City | RT-4 RT-4 RT-4 RT-4 RT-4 RT-4 RT-4 RT-4 | 24 NORTH LAWNDALE 24 NORTH LAWNDALE 24 RAST GARFIELD PARK 24 NORTH LAWNDALE 24 WEST GARFIELD PARK 24 WEST GARFIELD PARK 24 WEST GARFIELD PARK 24 NORTH LAWNDALE 24 NORTH LAWNDALE 24 NORTH LAWNDALE 24 NORTH LAWNDALE 24 AUSTIN 24 AUSTIN 24 AUSTIN 24 NORTH LAWNDALE 24 WEST GARFIELD PARK 24 NORTH LAWNDALE | Verified Verified Verified Verified Verified Verified Partially Verified Unverified | 5/28/1988 - 11/14/1989 - 11/21/2001 - 3/31/1977 9/22/2000 - 11/9/1989 |
| 16-22-213-016-0000 16-14-401-033-0000 16-23-104-020-0000 16-23-306-004-0000 16-23-306-004-0000 16-23-120-007-0000 16-23-101-003-0000 16-22-227-006-0000 16-14-408-003-0000 16-15-411-030-0000 16-15-411-030-0000 16-15-411-030-0000 16-15-411-030-0000 16-22-109-003-0000 16-22-109-003-0000 16-22-109-003-0000 16-23-103-00000 16-23-103-00000 16-23-100-00000 16-23-100-00000 16-23-100-005-00000 16-23-100-005-00000 16-23-100-005-00000 16-23-100-005-00000 16-23-100-005-00000 16-23-100-005-00000 16-23-100-005-00000 16-23-100-005-00000 16-23-100-005-00000 16-23-100-005-00000 16-23-100-005-00000 16-23-100-005-00000 16-23-100-005-00000 16-23-100-005-00000 16-23-100-005-00000 16-23-100-005-00000 16-23-100-005-00000 16-23-100-005-00000 16-23-100-005-00000 16-23-100-005-000000 16-23-309-017-000000 | 3544 W DOUGLAS BLVD 1338 S KARLOV AVE 3412 W FLOURNOY ST 1216 S LAWNDALE AVE 1611 S LAWNDALE AVE 1637 W DOUGLAS BLVD 1234 S HARDING AVE 1511 S KEELER AVE 3921 W ROOSEVELT RD 4257 W ROOSEVELT RD 4257 W ROOSEVELT RD 4258 W ROOSEVELT RD 4258 W ROOSEVELT RD 4258 W ROOSEVELT RD 4258 W ROOSEVELT RD 4259 W ROOSEVELT RD 4258 W ROOSEVELT RD 4259 W ROOSEVELT RD 4258 KARLOV AVE 1254 S KARLOV AVE 1254 S KARLOV AVE 1254 S KARLOV AVE 1219 S KARLOV AVE 1219 S KARLOV ST 4709 W HARRISON ST 4708 W FLOURNOY ST 14708 W FLOURNOY ST 14708 W FLOURNOY ST 14708 W FLOURNOY ST 1222 S AVERS AVE 1245 S INDEPENDENCE BLVD 2111 S PULASKI RD 1847 S HARDING AVE | Owned by City | RT-4 RT-4 RT-4 RT-4 RT-4 RT-4 B3-2 CT-2 RT-4 RS-3 RT-4 RT-4 RT-5 M1-2 B3-2 B3-2 RT-4 RT-4 RT-4 RT-5 M1-2 RT-4 RT-4 RT-5 RT-4 RT-6 RT-7 RT-7 RT-7 RT-7 RT-7 RT-7 RT-7 RT-7 | 24 NORTH LAWNDALE 24 NORTH LAWNDALE 24 RAST GARFIELD PARK 24 NORTH LAWNDALE | Verified Verified Verified Verified Verified Partially Verified Partially Verified Unverified Verified Unverified | 5/28/1988 - 11/14/1989 - 11/21/2001 - 3/31/1977 9/22/2000 - 11/9/1989 |
| 16-22-213-016-0000 16-13-104-020-0000 16-23-306-004-0000 16-23-306-004-0000 16-23-120-007-0000 16-23-100-300-0000 16-22-227-006-0000 16-23-101-003-0000 16-13-101-003-0000 16-13-413-006-0000 16-15-413-006-0000 16-15-413-006-0000 16-22-109-003-00000 16-22-109-003-00000 16-22-206-007-00000 16-23-100-005-00000 16-15-300-005-00000 16-15-300-005-00000 16-15-300-005-00000 16-15-300-005-00000 16-15-300-005-00000 16-23-105-005-00000 16-23-105-005-000000 16-23-105-005-000000000000000000000000000000 | 3544 W DOUGLAS BLVD 1338 S KARLOV AVE 3412 W FLOURNOY ST 1216 S LAWNDALE AVE 1611 S LAWNDALE AVE 1611 S LAWNDALE AVE 1611 S LAWNDALE AVE 1611 S KELER AVE 1511 S KEELER AVE 1511 S KEELER AVE 1511 S KEELER AVE 1511 S KEELER AVE 1512 S KARLOV AVE 1513 S KARLOV AVE 1513 S KARLOV AVE 1409 S KILBOURN AVE 1249 S KARLOV AVE 1217 S TROY ST 4709 W HARRISON ST 4709 W HARRISON ST 4709 W HARRISON ST 4709 W HARRISON ST 1604 S PULASKI RD 3873 W FLOURNOY ST 1622 S AVERS AVE 1221 S INDEPENDENCE BLVD 1211 S PULASKI RD 1847 S HARDING AVE 1255 S CHRISTIANA AVE | Owned by City | RT-4 RT-4 RT-4 RT-4 RT-4 RT-4 RT-4 RT-4 | 24 NORTH LAWNDALE 24 NORTH LAWNDALE 24 RAST GARFIELD PARK 24 NORTH LAWNDALE 24 PAST GARFIELD PARK 24 WEST GARFIELD PARK 24 WEST GARFIELD PARK 24 NORTH LAWNDALE | Verified Verified Verified Verified Verified Verified Partially Verified Verified Unverified | 5/28/1988 - 11/14/1989 - 11/21/2001 - 3/31/1977 9/22/2000 - 11/9/1989 |
| 16-22-213-016-0000 16-14-401-033-0000 16-23-104-020-0000 16-23-306-004-0000 16-23-306-004-0000 16-23-120-007-0000 16-23-101-003-0000 16-23-101-003-0000 16-14-408-003-0000 16-15-411-030-0000 16-15-411-030-0000 16-15-411-030-0000 16-15-411-030-0000 16-15-411-030-0000 16-15-411-030-0000 16-15-411-030-0000 16-15-300-00000 16-15-300-010-0000 16-15-300-010-0000 16-15-300-010-0000 16-15-300-010-0000 16-23-100-005-0000 16-23-100-005-0000 16-23-101-005-0000 16-23-101-005-0000 16-23-101-005-0000 16-23-101-005-0000 16-23-101-005-0000 16-23-101-005-0000 16-23-101-005-0000 16-23-101-005-0000 16-23-101-005-0000 16-23-101-005-0000 16-23-101-005-0000 16-23-101-005-0000 16-23-101-005-0000 16-23-101-005-0000 16-23-101-005-0000 16-23-101-005-0000 16-23-101-005-0000 16-23-101-005-0000 | 3544 W DOUGLAS BLVD 1338 S KARLOV AVE 3412 W FLOURNOY ST 1216 S LAWNDALE AVE 1611 S LAWNDALE AVE 1637 W DOUGLAS BLVD 1234 S HARDING AVE 1511 S KEELER AVE 3921 W ROOSEVELT RD 4257 W ROOSEVELT RD 4257 W ROOSEVELT RD 4257 W ROOSEVELT RD 4258 W ROOSEVELT RD 4258 W ROOSEVELT RD 4258 W ROOSEVELT RD 4258 W ROOSEVELT RD 4251 W ROOSEVELT RD 4251 W ROOSEVELT RD 4251 W ROOSEVELT RD 425 S KARLOV AVE 1254 S KARLOV AVE 1254 S KEELER AVE 1219 S KARLOV AVE 1219 S KARLOV AVE 1219 S KARLOV ST 4709 W HARRISON ST 4709 W HARRISON ST 4709 W HARRISON ST 4709 W FLOURNOY ST 1204 S PULJSKI RD 3947 W ROOSEVELT RD 3853 W FLOURNOY ST 1225 S AVERS AVE 1245 S INDEPENDENCE BLVD 2111 S PULASKI RD 1847 S HARDING AVE 1555 S CHRISTIANA AVE 1256 S ALBANY AVE | Owned by City | RT-4 RT-4 RT-4 RT-4 RT-4 RT-4 B3-2 CT-2 RT-4 RS-3 RT-4 RT-4 RT-5 M1-2 B3-2 B3-2 RT-4 RT-4 RT-4 RT-4 RT-4 RT-4 RT-4 RT-4 | 24 NORTH LAWNDALE 24 NORTH LAWNDALE 24 RAST GARFIELD PARK 24 NORTH LAWNDALE | Verified Verified Verified Verified Verified Partially Verified Partially Verified Unverified | 5/28/1988 - 11/14/1989 - 11/21/2001 - 3/31/1977 9/22/2000 - 11/9/1989 |
| 16-22-213-016-0000 16-13-104-020-0000 16-23-306-004-0000 16-23-306-004-0000 16-23-120-007-0000 16-23-120-007-0000 16-23-101-003-00000 16-22-227-006-0000 16-13-413-006-0000 16-15-413-006-0000 16-15-413-006-0000 16-15-413-006-0000 16-22-109-003-00000 16-22-109-003-00000 16-22-109-003-00000 16-22-206-007-00000 16-23-100-0000000 16-15-300-00000000000000000000000000000000 | 3544 W DOUGLAS BLVD 1338 S KARLOV AVE 3412 W FLOURNOY ST 1216 S LAWNDALE AVE 1611 S LAWNDALE AVE 1611 S LAWNDALE AVE 1611 S LAWNDALE AVE 1611 S KARLOV AVE 1511 S KEELER AVE 1511 S KEELER AVE 1511 S KEELER AVE 1512 S KARLOV AVE 1409 S KILBOURN AVE 1409 S KARLOV AVE 1409 S KARLOV AVE 1219 S KARLOV AVE 1217 S TROY ST 4709 W HARRISON ST 4709 W HARRISON ST 4709 W HARRISON ST 1604 S PULASKI RD 3854 W FLOURNOY ST 1622 S AVERS AVE 1222 S AVERS AVE 1225 S INDEPENDENCE BLVD 2111 S PULASKI RD 1847 S HARDING AVE 1555 S CHRISTIANA AVE 1256 S ALBANY AVE 1530 S KEDZIE AVE 1316 W ISTH PL | Owned by City | RT-4 RT-4 RT-4 RT-4 RT-4 RT-4 RT-4 RT-3 RT-4 RT-4 RT-4 RT-4 RT-4 RT-4 RT-4 RT-4 | 24 NORTH LAWNDALE 24 NORTH LAWNDALE 24 RAST GARFIELD PARK 24 NORTH LAWNDALE 24 PAST GARFIELD PARK 24 WEST GARFIELD PARK 24 WEST GARFIELD PARK 24 NORTH LAWNDALE | Verified Verified Verified Verified Verified Verified Partially Verified Verified Inverified Unverified | 5/28/1998 - 11/14/1989 - 11/12/2001 - 3/31/1977 - 9/22/2000 - 11/9/1989 |
| 16-22-213-016-0000 16-13-104-020-0000 16-23-104-020-0000 16-23-306-004-0000 16-23-100-007-0000 16-23-100-007-0000 16-23-101-003-0000 16-23-101-003-0000 16-23-101-003-0000 16-13-101-003-0000 16-13-411-030-0000 16-13-411-030-0000 16-13-411-030-0000 16-13-411-030-0000 16-22-109-003-0000 16-22-109-003-0000 16-22-109-003-0000 16-23-101-011-0000 16-13-300-016-0000 16-13-300-016-0000 16-13-300-016-0000 16-23-101-0000 16-23-101-0000 16-23-101-0000 16-23-101-0000 16-23-101-0000 16-23-101-0000 16-23-101-0000 16-23-101-0000 16-23-101-0000 16-23-229-029-0000 16-24-101-042-0000 16-23-229-029-0000 16-24-101-042-0000 16-24-101-042-0000 16-23-101-0000 16-24-101-0000 16-24-101-0000 16-24-101-0000 16-24-101-0000 16-24-101-0000 16-24-101-0000 16-24-101-0000 16-24-101-0000 16-23-101-0000 | 3544 W DOUGLAS BLVD 1338 S KARLOV AVE 3412 W FLOURNOY ST 1216 S LAWNDALE AVE 1611 S LAWNDALE AVE 1611 S LAWNDALE AVE 1611 S LAWNDALE AVE 1637 W DOUGLAS BLVD 1234 S HARDING AVE 1511 S KEELER AVE 3921 W ROOSEVELT RD 3551 W LEXINGTON ST 720 S KARLOV AVE 1409 S KILBOURN AVE 1245 S KEELER AVE 1219 S KARLOV AVE 1217 S TROY ST 4709 W HARRISON ST 4709 W HARRISON ST 4709 W HARRISON ST 1604 S PULASKI RD 3947 W ROOSEVELT RD 3853 W FLOURNOY ST 1222 S AVERS AVE 1245 S INDEPENDENCE BLVD 2111 S PULASKI RD 1847 S HARDING AVE 1555 S CHRISTIANA AVE 1256 S ALBANY AVE 1550 S KEDZIE AVE 1336 W 1511 PL 1300 S HARDING AVE | Owned by City | RT-4 RT-4 RT-4 RT-4 RT-4 RT-4 RT-4 RT-4 | 24 NORTH LAWNDALE 24 NORTH LAWNDALE 24 RAST GARFIELD PARK 24 NORTH LAWNDALE 24 WEST GARFIELD PARK 24 WEST GARFIELD PARK 24 WEST GARFIELD PARK 24 NORTH LAWNDALE | Verified Verified Verified Verified Verified Partially Verified Partially Verified Unverified | 5/28/1998 - 11/14/1989 - 11/12/12001 - 3/31/1977 9/22/2000 - 11/9/1989 |
| 16-22-213-016-0000 16-14-401-033-0000 16-23-104-020-0000 16-23-306-004-0000 16-23-306-004-0000 16-23-120-007-00000 16-23-101-003-00000 16-22-227-006-0000 16-14-408-003-0000 16-15-411-030-00000 16-15-411-030-00000 16-15-411-030-00000 16-15-411-030-00000 16-15-411-030-00000 16-15-411-030-00000 16-15-411-00000000000000000000000000000000 | 3544 W DOUGLAS BLVD 1338 S KARLOV AVE 3412 W FLOURNOY ST 1216 S LAWNDALE AVE 1611 S LAWNDALE AVE 1611 S LAWNDALE AVE 1637 W DOUGLAS BLVD 1234 S HARDING AVE 1511 S KEELER AVE 3921 W ROOSEVELT RD 4257 W ROOSEVELT RD 4257 W ROOSEVELT RD 4257 W ROOSEVELT RD 4258 W ROOSEVELT RD 4251 W RARLOV AVE 1254 S KARLOV AVE 1254 S KARLOV AVE 1254 S KARLOV AVE 1219 S KARLOV AVE 1219 S KARLOV ST 4709 W HARRISON ST 4709 W HARRISON ST 4709 W HARRISON ST 4709 W FLOURNOY ST 1604 S PULASKI RD 3947 W ROOSEVELT RD 3853 W FLOURNOY ST 1225 S AVERS AVE 1245 S INDEPENDENCE BLVD 2111 S PULASKI RD 1847 S HARDING AVE 1555 S CHRISTIANA AVE 1256 S ALBANY AVE 1350 S KEDZIE AVE 1316 W 15TH PL 1300 S HARDING AVE 1634 S PULASKI RD | Owned by City | RT-4 RT-4 RT-4 RT-4 RT-4 RT-4 RT-4 B3-2 CT-2 RT-4 RS-3 RT-4 RT-4 RM-5 M1-2 B3-2 B3-2 RT-4 RT-4 RT-4 RT-4 RT-4 RT-4 RT-5 M1-2 RT-6 RT-7 RT-7 RT-7 RT-7 RT-8 RT-1 RT-1 RT-1 RT-1 RT-1 RT-1 RT-1 RT-1 | 24 NORTH LAWNDALE 24 NORTH LAWNDALE 24 RAST GARFIELD PARK 24 NORTH LAWNDALE | Verified Verified Verified Verified Verified Partially Verified Partially Verified Unverified | 5/28/1998 - 11/14/1989 - 11/12/2001 - 3/31/1977 - 9/22/2000 - 11/9/1989 |
| 16-22-213-016-0000 16-13-104-020-0000 16-23-104-020-0000 16-23-306-004-0000 16-23-120-007-0000 16-23-100-030-0000 16-22-227-006-0000 16-23-101-003-00000 16-13-11-030-0000 16-13-11-030-0000 16-15-11-030-0000 16-15-11-030-0000 16-15-11-030-0000 16-15-11-00000 16-15-11-00000 16-15-11-00000 16-15-100000 16-15-000000 16-15-0000000000000000000000000000000000 | 3544 W DOUGLAS BLVD 1338 S KARLOV AVE 3412 W FLOURNOY ST 1216 S LAWNDALE AVE 1611 S LAWNDALE AVE 1611 S LAWNDALE AVE 1611 S LAWNDALE AVE 1611 S LAWNDALE AVE 1511 S KEELER AVE 1511 S KEELER AVE 1511 S KEELER AVE 1521 W ROOSEVELT RD 3551 W LEXINGTON ST 720 S KARLOV AVE 1409 S KILBOURN AVE 1409 S KILBOURN AVE 1219 S KARLOV AVE 1217 S TROY ST 4709 W HARRISON ST 4709 W HARRISON ST 4709 W HARRISON ST 1604 S PULASKI RD 3854 W FLOURNOY ST 1622 S AVERS AVE 1222 S AVERS AVE 1225 S INDEPENDENCE BLVD 2111 S PULASKI RD 1847 S HARDING AVE 1530 S KEDZIE AVE 1530 S KEDZIE AVE 1530 S HARDING AVE 1530 S HARDING AVE 1530 S HARDING AVE | Owned by City | RT-4 RT-4 RT-4 RT-4 RT-4 RT-4 RT-4 RT-4 | 24 NORTH LAWNDALE 24 NORTH LAWNDALE 24 RAST GARFIELD PARK 24 NORTH LAWNDALE 24 PAST GARFIELD PARK 24 WEST GARFIELD PARK 24 WEST GARFIELD PARK 24 NORTH LAWNDALE | Verified Verified Verified Verified Verified Verified Verified Partially Verified Unverified | 5/28/1998 - 11/14/1989 - 11/12/12001 - 3/31/1977 9/22/2000 - 11/9/1989 |
| 16-22-213-016-0000 16-14-401-033-0000 16-23-104-020-0000 16-23-306-004-0000 16-23-306-004-0000 16-23-120-007-00000 16-23-101-003-00000 16-22-227-006-0000 16-14-408-003-0000 16-15-411-030-00000 16-15-411-030-00000 16-15-411-030-00000 16-15-411-030-00000 16-15-411-030-00000 16-15-411-030-00000 16-15-411-00000000000000000000000000000000 | 3544 W DOUGLAS BLVD 1338 S KARLOV AVE 3412 W FLOURNOY ST 1216 S LAWNDALE AVE 1611 S LAWNDALE AVE 1611 S LAWNDALE AVE 1637 W DOUGLAS BLVD 1234 S HARDING AVE 1511 S KEELER AVE 3921 W ROOSEVELT RD 4257 W ROOSEVELT RD 4257 W ROOSEVELT RD 4257 W ROOSEVELT RD 4258 W ROOSEVELT RD 4251 W RARLOV AVE 1254 S KARLOV AVE 1254 S KARLOV AVE 1254 S KARLOV AVE 1219 S KARLOV AVE 1219 S KARLOV ST 4709 W HARRISON ST 4709 W HARRISON ST 4709 W HARRISON ST 4709 W FLOURNOY ST 1604 S PULASKI RD 3947 W ROOSEVELT RD 3853 W FLOURNOY ST 1225 S AVERS AVE 1245 S INDEPENDENCE BLVD 2111 S PULASKI RD 1847 S HARDING AVE 1555 S CHRISTIANA AVE 1256 S ALBANY AVE 1350 S KEDZIE AVE 1316 W 15TH PL 1300 S HARDING AVE 1634 S PULASKI RD | Owned by City | RT-4 RT-4 RT-4 RT-4 RT-4 RT-4 RT-4 B3-2 CT-2 RT-4 RS-3 RT-4 RT-4 RM-5 M1-2 B3-2 B3-2 RT-4 RT-4 RT-4 RT-4 RT-4 RT-4 RT-5 M1-2 RT-6 RT-7 RT-7 RT-7 RT-7 RT-8 RT-1 RT-1 RT-1 RT-1 RT-1 RT-1 RT-1 RT-1 | 24 NORTH LAWNDALE 24 NORTH LAWNDALE 24 RAST GARFIELD PARK 24 NORTH LAWNDALE | Verified Verified Verified Verified Verified Partially Verified Partially Verified Unverified | 5/28/1998 - 11/14/1989 - 11/12/12001 - 3/31/1977 9/22/2000 - 11/9/1989 |
| 16-22-213-016-0000 16-13-104-020-0000 16-23-104-020-0000 16-23-306-004-0000 16-23-120-007-0000 16-23-100-030-0000 16-22-227-006-0000 16-23-101-003-00000 16-13-11-030-0000 16-13-11-030-0000 16-15-11-030-0000 16-15-11-030-0000 16-15-11-030-0000 16-15-11-00000 16-15-11-00000 16-15-11-00000 16-15-100000 16-15-000000 16-15-0000000000000000000000000000000000 | 3544 W DOUGLAS BLVD 1338 S KARLOV AVE 3412 W FLOURNOY ST 1216 S LAWNDALE AVE 1611 S LAWNDALE AVE 1611 S LAWNDALE AVE 1611 S LAWNDALE AVE 1611 S LAWNDALE AVE 1511 S KEELER AVE 1511 S KEELER AVE 1511 S KEELER AVE 1521 W ROOSEVELT RD 3551 W LEXINGTON ST 720 S KARLOV AVE 1409 S KILBOURN AVE 1409 S KILBOURN AVE 1219 S KARLOV AVE 1217 S TROY ST 4709 W HARRISON ST 4709 W HARRISON ST 4709 W HARRISON ST 1604 S PULASKI RD 3854 W FLOURNOY ST 1622 S AVERS AVE 1222 S AVERS AVE 1225 S INDEPENDENCE BLVD 2111 S PULASKI RD 1847 S HARDING AVE 1530 S KEDZIE AVE 1530 S KEDZIE AVE 1530 S HARDING AVE 1530 S HARDING AVE 1530 S HARDING AVE | Owned by City | RT-4 RT-4 RT-4 RT-4 RT-4 RT-4 RT-4 RT-4 | 24 NORTH LAWNDALE 24 NORTH LAWNDALE 24 RAST GARFIELD PARK 24 NORTH LAWNDALE 24 PAST GARFIELD PARK 24 WEST GARFIELD PARK 24 WEST GARFIELD PARK 24 NORTH LAWNDALE | Verified Verified Verified Verified Verified Verified Verified Partially Verified Unverified | 5/28/1998 - 11/14/1989 - 11/12/12001 - 3/31/1977 9/22/2000 - 11/9/1989 |
| 16-22-213-016-0000 16-13-104-020-0000 16-23-306-004-0000 16-23-306-004-0000 16-23-120-007-0000 16-23-120-007-0000 16-23-22-70-00000 16-23-202-045-0000 16-13-413-006-0000 16-15-413-006-0000 16-15-413-006-0000 16-15-413-006-0000 16-15-413-006-0000 16-15-413-006-0000 16-15-413-006-0000 16-22-109-003-00000 16-22-109-003-00000 16-23-101-00000 16-23-100-005-00000 16-23-100-005-00000 16-23-100-005-00000 16-23-100-005-00000 16-23-100-005-00000 16-23-100-005-00000 16-23-100-005-00000 16-23-100-005-00000 16-23-100-005-000000 16-23-100-005-000000 16-23-100-005-000000000000000000000000000000 | 3544 W DOUGLAS BLVD 1338 S KARLOV AVE 3412 W FLOURNOY ST 1216 S LAWNDALE AVE 1611 S LAWNDALE AVE 1611 S LAWNDALE AVE 1637 W DOUGLAS BLVD 1234 S HARDING AVE 1511 S KEELER AVE 3921 W ROOSEVELT RD 3551 W LEXINGTON ST 720 S KARLOV AVE 733 S KARLOV AVE 1249 S KARLOV AVE 1254 S KEELER AVE 1219 S KARLOV AVE 1254 S KEELER AVE 1219 S KARLOV ST 4709 W HARRISON ST 4709 W HARRISON ST 4709 W HOURNOY ST 1604 S PULASKI RD 3853 W FLOURNOY ST 1225 S AVERS AVE 1245 S INDEPENDENCE BLVD 1211 S PULASKI RD 1847 S HARDING AVE 1555 S CHRISTIANA AVE 1256 S ALBANY AVE 1350 S KEDZIE AVE 1316 W 15TH PL 1300 S HARDING AVE 1535 S KEDZIE AVE 1316 W 15TH PL 1300 S HARDING AVE 1535 S KEDZIE AVE 1315 K ILDARE AVE 1545 S KILDARE AVE 1545 S KILDARE AVE | Owned by City | RT-4 RT-4 RT-4 RT-4 RT-4 RT-4 RT-4 RT-4 | 24 NORTH LAWNDALE 24 NORTH LAWNDALE 24 RAST GARFIELD PARK 24 NORTH LAWNDALE 24 RAST GARFIELD PARK 24 WEST GARFIELD PARK 24 WEST GARFIELD PARK 24 WEST GARFIELD PARK 24 NORTH LAWNDALE | Verified Verified Verified Verified Verified Verified Partially Verified Verified Unverified | 5/28/1998 - 11/14/1989 - 11/12/12001 - 3/31/1977 9/22/2000 - 11/9/1989 |
| 16-22-213-016-0000 16-13-104-020-0000 16-23-104-020-0000 16-23-306-004-0000 16-23-120-007-0000 16-23-120-007-0000 16-23-101-003-00000 16-23-101-003-00000 16-13-101-003-00000 16-13-411-030-0000 16-15-411-030-0000 16-15-411-030-0000 16-15-411-000000 16-15-101-00000 16-15-101-00000 16-15-300-016-00000 16-15-300-016-00000 16-15-300-016-00000 16-15-300-016-00000 16-15-300-016-00000 16-13-300-017-00000 16-23-107-0000000000000000000000000000000000 | 3544 W DOUGLAS BLVD 1338 S KARLOV AVE 3412 W FLOURNOY ST 1216 S LAWNDALE AVE 1611 S LAWNDALE AVE 1611 S LAWNDALE AVE 1611 S LAWNDALE AVE 1611 S LAWNDALE AVE 1511 S KEELER AVE 1511 S KEELER AVE 1511 S KEELER AVE 1511 S KEELER AVE 1512 S KARLOV AVE 1409 S KILBOURN AVE 1409 S KARLOV AVE 1409 S KARLOV AVE 1219 S KARLOV AVE 1217 S TROY ST 4709 W HARRISON ST 4709 W HARRISON ST 4709 W HARRISON ST 1604 S PULASKI RD 3874 W FLOURNOY ST 1622 S AVERS AVE 1222 S AVERS AVE 1225 S NIDEPENDENCE BLVD 2111 S PULASKI RD 1847 S HARDING AVE 1555 S CHRISTIANA AVE 1256 S ALBANY AVE 1530 S KEDZIE AVE 1316 W 15TH PL 1300 S HARDING AVE 1531 S KILDARE AVE 1534 S KILDARE AVE 1531 S KILDARE AVE 1545 S KILDARE AVE | Owned by City | RT-4 RT-4 RT-4 RT-4 RT-4 RT-4 RT-4 RT-4 | 24 NORTH LAWNDALE 24 NORTH LAW | Verified Verified Verified Verified Verified Verified Verified Verified Partially Verified Unverified | 5/28/1998 - 11/14/1989 - 11/12/12001 - 3/31/1977 9/22/2000 - 11/9/1989 |
| 16-22-213-016-0000 16-13-104-020-0000 16-23-104-020-0000 16-23-306-004-0000 16-23-100-007-0000 16-23-120-007-0000 16-23-120-007-0000 16-23-101-003-0000 16-23-101-003-0000 16-23-101-003-0000 16-13-411-030-0000 16-13-411-030-0000 16-13-411-030-0000 16-13-411-030-0000 16-22-109-003-0000 16-22-109-003-0000 16-22-109-003-0000 16-23-101-0000 16-23-101-0000 16-23-101-0000 16-23-101-0000 16-23-101-0000 16-23-101-0000 16-23-101-0000 16-23-101-0000 16-23-101-0000 16-23-101-0000 16-23-101-0000 16-23-101-0000 16-23-101-0000 16-23-101-0000 16-23-101-0000 16-23-101-0000 16-23-101-0000 16-23-101-0000 16-23-101-0000 16-23-101-0000 16-23-101-0000 16-23-101-0000 16-23-101-0000 16-23-101-0000 16-23-101-0000 16-23-101-0000 16-23-101-0000 16-23-101-0000 16-23-101-0000 16-23-101-0000 16-23-101-0000 16-23-101-0000 16-23-101-0000 16-23-101-0000 16-23-101-0000 16-23-101-0000 16-23-101-0000 16-23-101-0000 16-23-101-0000 16-23-101-0000 | 3544 W DOUGLAS BLVD 1338 S KARLOV AVE 3412 W FLOURNOY ST 1216 S LAWNDALE AVE 1611 S LAWNDALE AVE 1611 S LAWNDALE AVE 1637 W DOUGLAS BLVD 1234 S HARDING AVE 1511 S KEELER AVE 3921 W ROOSEVELT RD 4257 W ROOSEVELT RD 4257 W ROOSEVELT RD 4257 W ROOSEVELT RD 4258 W ROOSEVELT RD 4258 W ROOSEVELT RD 4258 W ROOSEVELT RD 4258 W ROOSEVELT RD 4259 W ROOSEVELT RD 4259 W ROOSEVELT RD 4259 S KARLOV AVE 1249 S KARLOV AVE 1254 S KEELER AVE 1219 S KARLOV ST 4708 W HARRISON ST 4708 W FLOURNOY ST 1604 S PULASKI RD 3947 W ROOSEVELT RD 3853 W FLOURNOY ST 1222 S AVERS AVE 1245 S INDEPENDENCE BLVD 1211 S PULASKI RD 1847 S HARDING AVE 1550 S CHRISTIANA AVE 1550 S CHRISTIANA AVE 1550 S KEDZIE AVE 1316 W 15TH PL 1300 S HARDING AVE 1634 S PULASKI RD 1517 S KILDARE AVE 1541 S KILDARE AVE 1541 S KILDARE AVE 1538 S TRIPP AVE | Owned by City | RT-4 RT-4 RT-4 RT-4 RT-4 RT-4 RT-4 RT-4 | 24 NORTH LAWNDALE | Verified Verified Verified Verified Verified Verified Partially Verified Verified Partially Verified Unverified | 5/28/1998 - 11/14/1989 - 11/12/12001 - 3/31/1977 9/22/2000 - 11/9/1989 |
| 16-22-213-016-0000 16-13-104-020-0000 16-23-306-004-0000 16-23-306-004-0000 16-23-100-007-0000 16-23-100-007-0000 16-23-22-27-006-0000 16-23-202-045-0000 16-13-413-006-0000 16-15-413-006-0000 16-15-413-006-0000 16-15-413-006-0000 16-15-413-006-0000 16-15-413-006-0000 16-15-413-006-0000 16-15-413-006-0000 16-15-413-006-0000 16-15-30-007-00000 16-15-30-007-00000 16-15-30-007-00000 16-15-30-007-00000 16-23-107-007-00000 16-23-107-007-00000 16-23-107-007-00000 16-23-107-007-00000 16-23-107-007-00000 16-23-107-007-00000 16-23-107-007-00000 16-23-107-007-00000 16-23-107-007-00000 16-23-107-007-00000 16-23-107-007-00000 16-23-107-007-00000 16-23-107-007-00000 16-23-107-007-00000 16-23-107-007-00000 16-23-107-007-00000 16-23-107-00000 16-23-225-015-00000 16-22-225-015-00000 16-22-225-015-00000 16-22-225-015-00000 16-22-225-018-00000 16-22-225-018-00000 16-22-225-018-00000 16-22-225-018-00000 16-22-225-018-00000 16-22-225-018-00000 16-22-225-018-00000 16-22-225-018-00000 16-22-225-018-00000 16-22-225-018-00000 16-22-225-018-00000 16-22-225-018-00000 16-22-225-018-00000 16-22-225-018-00000 16-22-225-018-00000 16-22-225-018-00000 16-22-225-018-00000 16-22-225-018-00000 16-22-225-018-00000 16-22-225-018-00000 16-22-225-018-00000 16-22-225-018-00000 16-22-225-018-00000 16-22-225-018-00000 16-22-225-018-00000 16-22-225-018-00000 16-22-225-018-00000 16-22-225-018-00000 16-22-225-018-00000 16-22-225-018-00000 16-22-225-018-00000 16-22-225-018-00000 16-22-225-018-00000 | 3544 W DOUGLAS BLVD 1338 S KARLOV AVE 3412 W FLOURNOY ST 1216 S LAWNDALE AVE 1611 S LAWNDALE AVE 1611 S LAWNDALE AVE 1637 W DOUGLAS BLVD 1234 S HARDING AVE 1511 S KEELER AVE 3921 W ROOSEVELT RD 3551 W LEXINGTON ST 720 S KARLOV AVE 733 S KARLOV AVE 1249 S KARLOV AVE 1254 S KEELER AVE 1219 S KARLOV AVE 1254 S KEELER AVE 1219 S KARLOV AVE 1275 TROY ST 4709 W HARRISON ST 4709 W HARRISON ST 4708 W FLOURNOY ST 1604 S PULASKI RD 3847 W FLOURNOY ST 1225 S AVERS AVE 1245 S INDEPENDENCE BLVD 1211 S PULASKI RD 1847 S HARDING AVE 1555 S CHRISTIANA AVE 1556 S ALBANY AVE 1360 W 15TH PL 1300 S HARDING AVE 1316 W 15TH PL 1300 S HARDING AVE 1541 S KILDARE AVE 1541 S KILDARE AVE 1541 S KILDARE AVE 1545 S KILDARE AVE 1545 S KILDARE AVE 1541 S KILDARE AVE | Owned by City | RT-4 RT-4 RT-4 RT-4 RT-4 RT-4 RT-4 RT-4 | 24 NORTH LAWNDALE 24 NORTH LAWNDALE 24 RAST GARFIELD PARK 24 NORTH LAWNDALE 24 RAST GARFIELD PARK 24 WEST GARFIELD PARK 24 WEST GARFIELD PARK 24 WEST GARFIELD PARK 24 NORTH LAWNDALE 24 NORTH L | Verified Verified Verified Verified Verified Verified Verified Partially Verified Unverified | 5/28/1998 - 11/14/1989 - 11/12/12001 - 3/31/1977 9/22/2000 - 11/9/1989 |
| 16-22-213-016-0000 16-13-104-020-0000 16-23-306-004-0000 16-23-306-004-0000 16-23-120-007-0000 16-23-120-007-0000 16-23-101-003-00000 16-23-101-003-00000 16-13-101-003-00000 16-13-101-003-00000 16-15-113-006-0000 16-15-113-006-0000 16-15-113-006-0000 16-15-113-006-0000 16-15-100-0000 16-15-300-016-00000 16-15-300-016-00000 16-15-300-016-00000 16-15-300-016-00000 16-13-300-017-0000000000000000000000000000 | 3544 W DOUGLAS BLVD 1338 S KARLOV AVE 3412 W FLOURNOY ST 1216 S LAWNDALE AVE 1611 S LAWNDALE AVE 1611 S LAWNDALE AVE 1611 S LAWNDALE AVE 1611 S LAWNDALE AVE 1511 S KEELER AVE 1511 S KEELER AVE 1511 S KEELER AVE 1511 S KEELER AVE 1512 S KARLOV AVE 1409 S KILBOURN AVE 1409 S KILBOURN AVE 1295 S KARLOV AVE 1217 S TROY ST 1604 S PULASKI RD 3947 W ROOSEVELT RD 3853 W FLOURNOY ST 1622 S AVERS AVE 1222 S AVERS AVE 1225 S NEDEPENDENCE BLVD 2111 S PULASKI RD 1847 S HARDING AVE 1530 S KEDZIE AVE 1530 S KEDZIE AVE 1530 S KEDZIE AVE 1530 S HARDING AVE 1530 S HARDING AVE 1541 S KILDARE AVE 1541 S KILDARE AVE 1541 S KILDARE AVE 1545 S KILDARE AVE | Owned by City | RT-4 RT-4 RT-4 RT-4 RT-4 RT-4 RT-4 RT-4 | 24 NORTH LAWNDALE 24 NORTH LAW | Verified Verified Verified Verified Verified Verified Verified Partially Verified Unverified | 5/28/1998 - 11/14/1989 - 11/12/2001 - 3/31/1977 - 9/22/2000 - 11/9/1989 |
| 16-22-213-016-0000 16-13-104-020-0000 16-23-104-020-0000 16-23-306-004-0000 16-23-120-007-0000 16-23-120-007-0000 16-23-120-007-0000 16-23-101-003-0000 16-23-101-003-0000 16-13-101-003-0000 16-13-11-030-0000 16-13-11-030-0000 16-13-11-030-0000 16-13-11-00000 16-13-101-00000 16-13-101-00000 16-13-300-010-0000 16-13-300-010-0000 16-13-300-010-0000 16-13-300-010-0000 16-13-300-010-0000 16-13-300-010-0000 16-23-102-0000 16-23-102-0000 16-23-102-0000 16-23-102-0000 16-23-102-0000 16-23-102-0000 16-23-102-0000 16-23-102-0000 16-23-102-0000 16-23-102-0000 16-23-102-0000 16-23-102-0000 16-23-102-0000 16-23-102-0000 16-23-102-0000 16-23-102-0000 16-23-102-0000 16-23-102-0000 16-23-102-0000 16-23-102-0000 16-22-102-0000 16-22-102-0000 16-22-102-0000 16-22-102-0000 16-22-102-0000 16-22-11-02-0000 16-23-11-023-0000 16-23-11-023-0000 16-23-11-023-0000 | 3544 W DOUGLAS BLVD 1338 S KARLOV AVE 3412 W FLOURNOY ST 1216 S LAWNDALE AVE 1611 S LAWNDALE AVE 1611 S LAWNDALE AVE 1637 W DOUGLAS BLVD 1234 S HARDING AVE 1511 S KEELER AVE 3921 W ROOSEVELT RD 4257 W ROOSEVELT RD 4257 W ROOSEVELT RD 4257 W ROOSEVELT RD 4258 W ROOSEVELT RD 4258 W ROOSEVELT RD 4258 W ROOSEVELT RD 4258 KARLOV AVE 1239 S KARLOV AVE 1249 S KARLOV AVE 1254 S KEELER AVE 1219 S KARLOV AVE 1219 S KARLOV AVE 1219 S KARLOV AVE 1219 S TROY ST 4709 W HARRISON ST 4708 W FLOURNOY ST 1604 S PULASKI RD 3947 W ROOSEVELT RD 3853 W FLOURNOY ST 1222 S AVERS AVE 1245 S INDEPENDENCE BLVD 1211 S PULASKI RD 1847 S HARDING AVE 1555 S CHRISTIANA AVE 1556 S ALBANY AVE 1530 S KEDZIE AVE 1316 W 15TH PL 1300 S HARDING AVE 1541 S KILDARE AVE 1545 S KILDARE AVE 1538 S TRIPP AVE 1414 S KEDVALE AVE 3526 W ROOSEVELT RD 3652 W 16TH ST 825 S KILDARE AVE | Owned by City | RT-4 RT-4 RT-4 RT-4 RT-4 RT-4 RT-4 RT-3 RT-4 RT-5 RT-4 RT-5 RT-4 RT-5 RT-4 RT-4 RT-5 RT-4 RT-4 RT-5 RT-4 RT-4 RT-4 RT-4 RT-4 RT-4 RT-4 RT-4 | 24 NORTH LAWNDALE 24 NORTH LAW | Verified Verified Verified Verified Verified Verified Partially Verified Unverified | 5/28/1998 - 11/14/1989 - 11/12/12001 - 3/31/1977 9/22/2000 - 11/9/1989 |
| 16-22-213-016-0000 16-13-104-020-0000 16-23-306-004-0000 16-23-306-004-0000 16-23-120-007-0000 16-23-120-007-0000 16-23-22-27-006-0000 16-13-413-006-0000 16-13-413-006-0000 16-15-413-006-0000 16-15-413-006-0000 16-15-413-006-0000 16-15-413-006-0000 16-15-413-006-0000 16-15-413-006-0000 16-15-13-00-0000 16-15-13-00-0000 16-15-30-0000 16-15-30-0000 16-15-30-0000 16-15-30-0000 16-13-30-0000 16-23-317-005-0000 16-23-317-005-0000 16-23-317-005-0000 16-23-317-005-0000 16-23-317-005-0000 16-23-317-005-0000 16-23-317-005-0000 16-23-25-016-0000 16-23-25-016-0000 16-23-25-016-0000 16-23-25-016-0000 16-23-25-016-0000 16-23-25-016-0000 16-23-25-016-0000 16-23-25-016-0000 16-23-218-03-0000 16-23-128-03-0000 16-23-128-03-0000 16-23-128-03-0000 16-23-128-03-0000 16-23-128-03-0000 16-23-128-03-0000 16-23-128-03-0000 16-23-128-03-0000 16-23-128-03-0000 16-23-128-03-0000 16-23-131-03-0000 | 3544 W DOUGLAS BLVD 1338 S KARLOV AVE 3412 W FLOURNOY ST 1216 S LAWNDALE AVE 1611 S LAWNDALE AVE 1611 S LAWNDALE AVE 1611 S LAWNDALE AVE 1637 W DOUGLAS BLVD 1234 S HARDING AVE 1511 S KEELER AVE 3921 W ROOSEVELT RD 3551 W LEXINGTON ST 720 S KARLOV AVE 733 S KARLOV AVE 1249 S KARLOV AVE 1254 S KEELER AVE 1219 S KARLOV AVE 1254 S KEELER AVE 1219 S KARLOV AVE 1245 S KORLOV AVE 1254 S WELDENG ST 4709 W HARRISON ST 4709 W HARRISON ST 4709 W HARRISON ST 4708 W FLOURNOY ST 1604 S PULASKI RD 3843 W FLOURNOY ST 1225 A VERSA AVE 1245 S INDEPENDENCE BLVD 1211 S PULASKI RD 1847 S HARDING AVE 1555 S CHRISTIANA AVE 1256 S ALBANY AVE 1360 W 15TH PL 1300 S HARDING AVE 1513 S KEDZIE AVE 1316 W 15TH PL 1310 S HARDING AVE 1541 S KILDARE AVE 1545 S KILDARE AVE | Owned by City | RT-4 RT-4 RT-4 RT-4 RT-4 RT-4 RT-4 RT-3 RT-4 RT-4 RT-4 RT-4 RT-4 RT-4 RT-4 RT-4 | 24 NORTH LAWNDALE 24 NORTH LAWNDALE 24 RAST GARFIELD PARK 24 NORTH LAWNDALE 24 RAST GARFIELD PARK 24 WEST GARFIELD PARK 24 WEST GARFIELD PARK 24 WEST GARFIELD PARK 24 NORTH LAWNDALE 24 NORTH L | Verified Verified Verified Verified Verified Verified Verified Partially Verified Verified Unverified | 5/28/1998 - 11/14/1989 - 11/12/2001 - 3/31/1977 - 9/22/2000 - 11/9/1989 |
| 16-22-213-016-0000 16-13-104-020-0000 16-23-104-020-0000 16-23-306-004-0000 16-23-120-007-0000 16-23-120-007-0000 16-23-120-007-0000 16-23-101-003-0000 16-23-101-003-0000 16-13-101-003-0000 16-13-11-030-0000 16-13-11-030-0000 16-13-11-030-0000 16-13-11-00000 16-13-101-00000 16-13-101-00000 16-13-300-010-0000 16-13-300-010-0000 16-13-300-010-0000 16-13-300-010-0000 16-13-300-010-0000 16-13-300-010-0000 16-23-102-0000 16-23-102-0000 16-23-102-0000 16-23-102-0000 16-23-102-0000 16-23-102-0000 16-23-102-0000 16-23-102-0000 16-23-102-0000 16-23-102-0000 16-23-102-0000 16-23-102-0000 16-23-102-0000 16-23-102-0000 16-23-102-0000 16-23-102-0000 16-23-102-0000 16-23-102-0000 16-23-102-0000 16-23-102-0000 16-22-102-0000 16-22-102-0000 16-22-102-0000 16-22-102-0000 16-22-102-0000 16-22-11-02-0000 16-23-11-023-0000 16-23-11-023-0000 16-23-11-023-0000 | 3544 W DOUGLAS BLVD 1338 S KARLOV AVE 3412 W FLOURNOY ST 1216 S LAWNDALE AVE 1611 S LAWNDALE AVE 1611 S LAWNDALE AVE 1637 W DOUGLAS BLVD 1234 S HARDING AVE 1511 S KEELER AVE 3921 W ROOSEVELT RD 4257 W ROOSEVELT RD 4257 W ROOSEVELT RD 4257 W ROOSEVELT RD 4258 W ROOSEVELT RD 4258 W ROOSEVELT RD 4258 W ROOSEVELT RD 4258 KARLOV AVE 1239 S KARLOV AVE 1249 S KARLOV AVE 1254 S KEELER AVE 1219 S KARLOV AVE 1219 S KARLOV AVE 1219 S KARLOV AVE 1219 S TROY ST 4709 W HARRISON ST 4708 W FLOURNOY ST 1604 S PULASKI RD 3947 W ROOSEVELT RD 3853 W FLOURNOY ST 1222 S AVERS AVE 1245 S INDEPENDENCE BLVD 1211 S PULASKI RD 1847 S HARDING AVE 1555 S CHRISTIANA AVE 1556 S ALBANY AVE 1530 S KEDZIE AVE 1316 W 15TH PL 1300 S HARDING AVE 1541 S KILDARE AVE 1545 S KILDARE AVE 1538 S TRIPP AVE 1414 S KEDVALE AVE 3526 W ROOSEVELT RD 3652 W 16TH ST 825 S KILDARE AVE | Owned by City | RT-4 RT-4 RT-4 RT-4 RT-4 RT-4 RT-4 RT-3 RT-4 RT-5 RT-4 RT-5 RT-4 RT-5 RT-4 RT-4 RT-5 RT-4 RT-4 RT-5 RT-4 RT-4 RT-4 RT-4 RT-4 RT-4 RT-4 RT-4 | 24 NORTH LAWNDALE 24 NORTH LAW | Verified Verified Verified Verified Verified Verified Partially Verified Unverified | 5/28/1998 - 11/14/1989 - 11/12/12001 - 3/31/1977 9/22/2000 - 11/9/1989 |
| 16-22-213-016-0000 16-13-104-020-0000 16-23-306-004-0000 16-23-306-004-0000 16-23-120-007-0000 16-23-120-007-0000 16-23-101-003-00000 16-23-101-003-00000 16-13-101-003-00000 16-13-101-003-00000 16-13-101-003-00000 16-13-101-000000 16-13-101-000000 16-13-101-000000 16-13-101-000000 16-13-101-000000 16-13-101-000000 16-13-300-016-00000 16-13-300-016-00000 16-13-300-016-00000 16-13-300-016-00000 16-13-300-016-00000 16-13-300-016-00000 16-13-300-016-00000 16-13-300-016-00000 16-13-300-017-00000 16-23-102-017-00000 16-23-107-017-00000 16-23-107-017-00000 16-23-107-017-00000 16-23-107-017-00000 16-23-107-017-00000 16-23-107-017-00000 16-23-107-017-00000 16-23-107-017-00000 16-23-107-017-00000 16-23-107-017-00000 16-23-107-017-00000 16-23-107-017-00000 16-23-107-017-00000 16-23-107-017-00000 16-23-107-017-00000 16-23-107-017-00000 16-23-107-017-00000 16-23-107-017-00000 16-23-107-017-00000 16-23-107-017-00000 16-23-107-017-00000 16-23-107-017-00000 16-23-107-017-00000 16-23-107-017-00000 16-23-107-017-00000 16-23-107-017-00000 16-23-107-017-00000 16-23-107-017-00000 16-23-107-017-00000 16-23-107-017-00000 16-23-107-017-00000 16-23-107-017-00000 16-23-107-017-00000 16-23-107-017-00000 16-23-107-017-00000 16-23-107-017-00000 16-23-107-017-00000 16-23-107-017-00000 16-23-107-017-00000 16-23-107-017-00000 16-23-107-017-00000 16-23-107-017-00000 16-23-107-017-00000 16-23-107-017-00000 16-23-107-017-00000 16-23-107-017-00000 16-23-107-017-00000 16-23-107-017-00000 16-23-107-017-00000 16-23-107-017-00000 16-23-107-017-00000 16-23-107-017-00000 16-23-107-017-00000 16-23-107-017-00000 16-23-107-017-00000 16-23-107-017-00000 16-23-107-017-00000 16-23-107-017-00000 16-23-107-017-00000 16-23-107-017-00000 16-23-107-017-00000 16-23-107-017-00000 16-23-107-017-00000 16-23-107-017-00000 16-23-107-017-00000 | 3544 W DOUGLAS BLVD 1338 S KARLOV AVE 1318 S KARLOV AVE 3412 W FLOURNOY ST 1216 S LAWNDALE AVE 1611 S LAWNDALE AVE 1611 S LAWNDALE AVE 1611 S LAWNDALE AVE 1611 S KELER AVE 1511 S KELER AVE 1512 S KARLOV AVE 1355 W ROOSEVELT RD 3551 W LEXINGTON ST 720 S KARLOV AVE 1409 S KILBOURN AVE 1249 S KARLOV AVE 1295 S KARLOV AVE 1217 S TROY ST 1709 W HARRISON ST 1709 W HARRISON ST 1709 W HARRISON ST 1604 S PULASKI RD 3874 W ROOSEVELT RD 3853 W FLOURNOY ST 1222 S AVERS AVE 1224 S INIDEPENDENCE BLVD 2111 S PULASKI RD 1847 S HARDING AVE 1530 S KEDZIE AVE 1530 S KEDZIE AVE 1530 S KEDZIE AVE 1531 S KILDARE AVE 1541 S KILDARE AVE 1545 S KILDARE AVE 1541 S KODSVELT RD 3652 W 16TH ST 325 S KILDARE AVE 1541 S KILDARE AVE 1543 S KILDARE AVE 1541 S KODSVELT RD 3652 W 16TH ST 325 S KILDARE RAVE 1118 S KOSTNER AVE 1118 S KOSTNER AVE | Owned by City | RT-4 RT-4 RT-4 RT-4 RT-4 RT-4 RT-4 RT-4 | 24 NORTH LAWNDALE 24 NORTH LAWNDALE 24 RAST GARRIELD PARK 24 NORTH LAWNDALE 24 NORTH | Verified Verified Verified Verified Verified Verified Verified Partially Verified Unverified | 5/28/1998 - 11/14/1989 - 11/12/12001 - 3/31/1977 9/22/2000 - 11/9/1989 |
| 16-22-213-016-0000 16-13-104-020-0000 16-23-104-020-0000 16-23-306-004-0000 16-23-100-030-0000 16-23-120-007-0000 16-23-101-003-0000 16-23-101-003-0000 16-23-101-003-0000 16-13-101-003-0000 16-13-11-030-0000 16-13-11-030-0000 16-13-11-030-0000 16-13-11-00000 16-13-101-00000 16-13-300-010-0000 16-13-300-010-0000 16-13-300-010-0000 16-13-300-010-0000 16-13-300-010-0000 16-13-300-010-0000 16-13-300-010-0000 16-13-300-010-0000 16-23-101-0000 16-23-102-0000 16-23-102-0000 16-23-102-0000 16-23-102-0000 16-23-103-0000 16-23-103-0000 16-23-103-0000 16-23-103-0000 16-23-103-0000 16-23-103-0000 16-23-103-0000 16-23-103-0000 16-23-103-0000 16-23-103-0000 16-23-103-0000 16-23-103-0000 16-23-13-0000 16-23-13-0000 16-23-13-0000 16-23-13-0000 16-23-13-0000 16-23-13-00000 16-23-13-00000 16-23-13-00000 16-23-13-00000 16-23-13-00000 16-23-13-00000 16-23-13-00000 16-23-13-00000 16-23-13-00000 16-23-13-00000 16-23-13-00000 | 3544 W DOUGLAS BLVD 1338 S KARLOV AVE 3412 W FLOURNOY ST 1216 S LAWNDALE AVE 1611 S LAWNDALE AVE 1611 S LAWNDALE AVE 1637 W DOUGLAS BLVD 1234 S HARDING AVE 1511 S KEELER AVE 3921 W ROOSEVELT RD 4257 W ROOSEVELT RD 4257 W ROOSEVELT RD 4257 W ROOSEVELT RD 4258 W ROOSEVELT RD 4258 S KARLOV AVE 1239 S KARLOV AVE 1240 S KIRBOURN AVE 1254 S KARLOV AVE 1254 S KEELER AVE 1219 S KARLOV AVE 1219 S KARLOV AVE 1219 S KARLOV AVE 1219 S KARLOV AVE 1219 S TROY ST 4709 W HARRISON ST 4708 W FLOURNOY ST 1604 S PULASKI RD 3947 W ROOSEVELT RD 3853 W FLOURNOY ST 1225 S AUENS AVE 1245 S INDEPENDENCE BLVD 1211 S PULASKI RD 1847 S HARDING AVE 1555 S CHRISTIANA AVE 1550 S ALBANY AVE 1530 S KEDZIE AVE 1316 W 15TH PL 1300 S HARDING AVE 1541 S KILDARE AVE 1545 S KILDARE AVE | Owned by City | RT-4 RT-4 RT-4 RT-4 RT-4 RT-4 RT-4 RT-3 RT-4 RT-5 RT-4 RT-5 RT-4 RT-5 RT-4 RT-5 RT-4 RT-5 RT-4 RT-6 RT-7 RT-7 RT-7 RT-7 RT-7 RT-7 RT-7 RT-7 | 24 NORTH LAWNDALE 24 NORTH LAWNDALE 24 RAST GARFIELD PARK 24 NORTH LAWNDALE 24 NORTH | Verified Verified Verified Verified Verified Verified Partially Verified Verified Partially Verified Unverified | 5/28/1998 - 11/14/1989 - 11/12/12001 - 3/31/1977 9/22/2000 - 11/9/1989 |
| 16-22-213-016-0000 16-13-104-020-0000 16-23-306-004-0000 16-23-306-004-0000 16-23-120-007-0000 16-23-120-007-0000 16-23-22-27-006-0000 16-23-202-045-0000 16-13-413-006-0000 16-15-413-006-0000 16-15-413-006-0000 16-15-413-006-0000 16-15-413-006-0000 16-15-413-006-0000 16-15-413-006-0000 16-15-13-006-0000 16-15-13-006-0000 16-15-300-016-0000 16-15-300-016-0000 16-15-300-016-0000 16-13-309-017-0000 16-23-107-0000 16-23-107-0000 16-23-107-0000 16-23-107-0000 16-23-107-0000 16-23-107-0000 16-23-107-017-0000 16-23-107-017-0000 16-23-107-017-0000 16-23-107-017-0000 16-23-107-017-0000 16-23-107-017-0000 16-23-107-017-0000 16-23-107-017-0000 16-23-107-017-0000 16-23-107-017-0000 16-23-107-017-0000 16-23-107-017-0000 16-23-107-017-0000 16-23-107-017-0000 16-23-107-017-0000 16-23-107-017-0000 16-23-107-017-0000 16-23-107-017-0000 16-23-107-017-0000 16-23-107-017-0000 16-23-107-017-0000 16-23-107-017-0000 16-23-107-017-0000 16-23-107-017-0000 16-23-107-017-0000 16-23-107-017-0000 16-23-107-017-0000 16-23-107-017-0000 16-23-107-017-0000 16-23-107-017-0000 16-23-107-017-0000 16-23-107-017-0000 16-23-107-017-0000 16-23-107-017-0000 16-23-107-017-0000 16-23-107-017-0000 16-23-107-017-0000 16-23-107-017-0000 16-23-107-017-0000 16-23-107-017-0000 16-23-107-017-0000 16-23-107-017-0000 16-23-107-017-0000 16-23-107-017-0000 16-23-107-017-0000 16-23-107-017-0000 16-23-107-017-0000 16-23-107-017-0000 16-23-107-017-0000 16-23-107-017-0000 16-23-107-017-0000 16-23-107-017-0000 16-23-107-017-0000 16-23-107-017-0000 16-23-107-017-0000 16-23-107-017-0000 16-23-107-017-0000 16-23-107-017-0000 16-23-107-017-0000 16-23-107-017-0000 16-23-107-017-0000 16-23-107-017-0000 16-23-107-017-0000 16-23-107-017-0000 | 3544 W DOUGLAS BLVD 1338 S KARLOV AVE 13412 W FLOURNOY ST 1216 S LAWNDALE AVE 1611 S LAWNDALE AVE 1611 S LAWNDALE AVE 1637 W DOUGLAS BLVD 1234 S HARDING AVE 1511 S KEELER AVE 3921 W ROOSEVELT RD 3551 W LEXINGTON ST 720 S KARLOV AVE 733 S KARLOV AVE 1249 S KILBOURN AVE 1254 S KEELER AVE 1219 S KARLOV AVE 1254 S KEELER AVE 1219 S KARLOV AVE 1249 S KARLOV AVE 1254 S WELDENG ST 4709 W HARRISON ST 4709 W HARRISON ST 4709 W HARRISON ST 4708 W FLOURNOY ST 1604 S PULASKI RD 3843 W FLOURNOY ST 1225 S AVERS AVE 1245 S INDEPENDENCE BLVD 1211 S PULASKI RD 1355 S CHRISTIANA AVE 1256 S ALBANY AVE 1350 S KEDZIE AVE 1316 W 15TH PL 1300 S HARDING AVE 1541 S KILDARE AVE 1541 S KILDARE AVE 1541 S KILDARE AVE 1545 S KILDARE AVE 1546 S CHRISTIANA AVE 1141 S KEDVALE AVE 1158 S KOSTNER AVE 1151 S CENTRAL PARK AVE | Owned by City | RT-4 RT-4 RT-4 RT-4 RT-4 RT-4 RT-4 RT-3 RT-4 RT-4 RT-4 RT-4 RT-4 RT-4 RT-4 RT-4 | 24 NORTH LAWNDALE 24 NORTH LAWNDALE 24 RAST GARFIELD PARK 24 NORTH LAWNDALE 25 SOUTH LAWNDALE 26 NORTH LAWNDALE 27 NORTH LAWNDALE 28 SOUTH LAWNDALE 28 SOUTH LAWNDALE 28 NORTH LAWNDALE 28 SOUTH LAWNDALE 28 NORTH LAWNDALE 28 NORTH LAWNDALE 28 NORTH LAWNDALE 28 NORTH LAWNDALE 29 NORTH LAWNDALE 24 NORTH LAWNDALE 24 NORTH LAWNDALE 24 NORTH LAWNDALE 25 SOUTH LAWNDALE 26 NORTH LAWNDALE 27 NORTH LAWNDALE 28 NORTH LAWNDALE 29 NORTH LAWNDALE 24 NORTH LAWNDALE 24 NORTH LAWNDALE 25 NORTH LAWNDALE 26 NORTH LAWNDALE 27 NORTH LAWNDALE 27 NORTH LAWNDALE 28 NORTH LAWNDALE 29 NORTH LAWNDALE 24 NORTH LAWNDALE 24 NORTH LAWNDALE 25 NORTH LAWNDALE 26 NORTH LAWNDALE 27 NORTH LAWNDALE 27 NORTH LAWNDALE 28 NORTH LAWNDALE 29 NORTH LAWNDALE 29 NORTH LAWNDALE 20 NORTH LAWNDALE 24 NORTH LAWNDALE 25 NORTH LAWNDALE 26 NORTH LAWNDALE 27 NORTH LAWNDALE 27 NORTH LAWNDALE 28 NORTH LAWNDALE 29 NORTH LAWNDALE 29 NORTH LAWNDALE 20 NORTH LAWNDALE 20 NORTH LAWNDALE 21 NORTH LAWNDALE 24 NORTH LAWNDALE 24 NORTH LAWNDALE 25 NORTH LAWNDALE 26 NORTH | Verified Verified Verified Verified Verified Verified Verified Partially Verified Verified Unverified | 5/28/1998 - 11/14/1989 - 11/12/12001 - 3/31/1977 9/22/2000 - 11/9/1989 |
| 16-22-213-016-0000 16-13-104-020-0000 16-23-306-004-0000 16-23-306-004-0000 16-23-120-007-0000 16-23-100-030-0000 16-23-101-003-00000 16-23-101-003-00000 16-13-101-003-00000 16-13-101-003-00000 16-15-113-006-0000 16-15-113-006-0000 16-15-113-006-0000 16-15-101-00000 16-15-101-00000 16-15-101-00000 16-15-101-00000 16-15-300-016-00000 16-15-300-016-00000 16-13-300-016-00000 16-13-300-016-00000 16-23-102-00000 16-23-102-00000 16-23-103-00000 16-23-103-00000 16-23-103-00000 16-23-103-00000 16-23-103-00000 16-23-103-00000 16-23-103-00000 16-23-103-00000 16-23-103-00000 16-23-103-00000 16-23-103-000000 16-23-103-00000000000000000000000000000000 | 3544 W DOUGLAS BLVD 1338 S KARLOV AVE 1318 S KARLOV AVE 1318 S KARLOV AVE 1216 S LAWNDALE AVE 1611 S LAWNDALE AVE 1611 S LAWNDALE AVE 1637 W DOUGLAS BLVD 1234 S HARDING AVE 1511 S KEELER AVE 3921 W ROOSEVELT RD 4257 W ROOSEVELT RD 4257 W ROOSEVELT RD 4257 W ROOSEVELT RD 4257 W ROOSEVELT RD 4251 W REVINCTON ST 720 S KARLOV AVE 123 S KARLOV AVE 1249 S KARLOV AVE 1219 S KARLOV AVE 1217 S TROY ST 4709 W HARRISON ST 4708 W FLOURNOY ST 1604 S PULASKI RD 3947 W ROOSEVELT RD 3853 W FLOURNOY ST 1222 S AVERS AVE 1245 S INDEPENDENCE BLVD 1211 S PULASKI RD 1847 S HARDING AVE 1555 S CHRISTIANA AVE 1530 S KEDZIE AVE 1316 W 15TH PL 1300 S HARDING AVE 1531 S KILDARE AVE 1534 S TULASKI RD 1517 S KILDARE AVE 1535 S KILDARE AVE 1535 S KILDARE AVE 1535 S KILDARE AVE 1536 S KILDARE AVE 1536 S KILDARE AVE 1536 S KILDARE AVE 1538 S TRIPP AVE 1414 S KEDVALE AVE 1536 S KILDARE AVE 1538 S TRIPP AVE 1414 S KOSTNER AVE 1218 S KOSTNER AVE 1218 S KOSTNER AVE 1218 S KOSTNER AVE | Owned by City | RT-4 RT-4 RT-4 RT-4 RT-4 RT-4 RT-4 RT-5 RT-4 RT-5 RT-4 RT-5 RT-4 RT-5 RT-4 RT-6 RT-6 RT-6 RT-7 RT-7 RT-7 RT-7 RT-7 RT-7 RT-7 RT-7 | 24 NORTH LAWNDALE 24 NORTH LAW | Verified Verified Verified Verified Verified Verified Verified Partially Verified Unverified | 5/28/1998 - 11/14/1989 - 11/12/12001 - 3/31/1977 9/22/2000 - 11/9/1989 |
| 16-22-213-016-0000 16-13-104-020-0000 16-23-306-004-0000 16-23-306-004-0000 16-23-120-007-0000 16-23-120-007-0000 16-23-22-27-006-0000 16-23-202-045-0000 16-13-413-006-0000 16-15-413-006-0000 16-15-413-006-0000 16-15-413-006-0000 16-15-413-006-0000 16-15-413-006-0000 16-15-413-006-0000 16-15-413-006-0000 16-15-30-016-0000 16-15-30-016-0000 16-15-30-016-0000 16-15-30-016-0000 16-15-30-016-0000 16-15-30-016-0000 16-23-107-0000 16-23-107-0000 16-23-107-0000 16-23-107-017-0000 16-23-107-017-0000 16-23-107-017-0000 16-23-107-017-0000 16-23-107-017-0000 16-23-107-017-0000 16-23-107-017-0000 16-23-107-017-0000 16-23-107-017-0000 16-23-107-017-0000 16-23-107-017-0000 16-23-107-017-0000 16-23-107-017-0000 16-23-107-017-0000 16-23-13-01-01000 16-23-128-034-0000 16-23-128-034-0000 16-23-128-034-0000 16-23-128-034-0000 16-23-128-034-0000 16-23-128-034-0000 16-23-33-7-042-0000 16-23-33-7-042-0000 16-23-33-7-042-0000 16-23-33-7-042-0000 16-23-33-7-042-0000 16-23-33-0000 16-23-33-0000 16-23-30-0000 16-23-30-0000 16-23-30-0000 16-23-30-0000 16-23-30-0000 16-23-30-0000 16-23-30-00000 16-23-30-00000 16-23-30-00000 16-23-30-00000 16-23-30-00000 16-23-30-00000 16-23-30-00000 16-23-30-00000 16-23-30-00000 16-23-30-000000 16-23-30-00000000000000000000000000000000 | 3544 W DOUGLAS BLVD 1338 S KARLOV AVE 3412 W FLOURNOY ST 1216 S LAWNDALE AVE 1611 S LAWNDALE AVE 1611 S LAWNDALE AVE 1637 W DOUGLAS BLVD 1234 S HARDING AVE 1511 S KEELER AVE 3921 W ROOSEVELT RD 4257 W ROOSEVELT RD 4257 W ROOSEVELT RD 4257 W ROOSEVELT RD 4258 KARLOV AVE 1235 S KARLOV AVE 1249 S KIBBOURN AVE 1254 S KEELER AVE 1219 S KARLOV AVE 1254 S KEELER AVE 1219 S KARLOV AVE 1217 S TROY ST 4709 W HARRISON ST 4708 W FLOURNOY ST 1604 S PULASKI RD 3853 W FLOURNOY ST 1225 S AVE 1245 S INDEPENDENCE BLVD 1211 S PULASKI RD 1847 S HARDING AVE 1555 S CHRISTIANA AVE 1256 S ALBANY AVE 1530 S KEDZIE AVE 1316 W 15TH PL 1310 S HARDING AVE 1545 S KILDARE AVE 1546 S CHRISTIANA AVE 1941 S CENTRAL PARK AVE 1943 S KEDZIE AVE | Owned by City | RT-4 RT-4 RT-4 RT-4 RT-4 RT-4 RT-4 RT-4 | 24 NORTH LAWNDALE 24 NORTH LAWNDALE 24 RAST GARFIELD PARK 24 NORTH LAWNDALE | Verified Verified Verified Verified Verified Verified Verified Partially Verified Verified Unverified | 5/28/1998 - 11/14/1989 - 11/12/12001 - 3/31/1977 9/22/2000 - 11/9/1989 |
| 16-22-213-016-0000 16-13-104-020-0000 16-23-306-004-0000 16-23-306-004-0000 16-23-120-007-0000 16-23-120-007-0000 16-23-101-003-00000 16-23-101-003-00000 16-13-101-003-00000 16-13-413-006-0000 16-15-413-006-0000 16-15-413-006-0000 16-15-413-006-0000 16-15-413-006-0000 16-15-413-006-0000 16-22-109-003-00000 16-22-109-003-00000 16-23-100-000000 16-15-300-0016-00000 16-15-300-0016-00000 16-15-300-00000 16-15-300-00000 16-23-107-00000 16-23-107-00000 16-23-107-00000 16-23-107-00000 16-23-107-00000 16-23-107-00000 16-23-107-00000 16-23-107-00000 16-23-107-00000 16-23-107-00000 16-23-107-00000 16-23-107-00000 16-23-107-00000 16-23-107-00000 16-23-107-00000 16-23-107-00000 16-23-107-00000 16-23-107-00000 16-23-107-00000 16-23-107-00000 16-23-107-00000 16-23-107-00000 16-23-107-00000 16-23-128-00000 16-23-128-00000 16-23-128-038-00000 16-23-128-038-00000 16-23-128-038-00000 16-23-128-038-00000 16-23-128-038-00000 16-23-128-038-00000 16-23-128-038-00000 16-23-128-038-00000 16-23-128-038-00000 16-23-128-038-00000 16-23-128-038-00000 16-23-128-038-00000 16-23-128-038-00000 16-23-128-038-00000 16-23-128-038-00000 16-23-128-038-00000 16-23-128-038-00000 16-23-128-038-00000 16-23-128-038-00000 16-23-128-038-00000 16-23-128-038-00000 16-23-128-038-00000 16-23-128-038-000000000000000000000000000000000 | 3544 W DOUGLAS BLVD 1338 S KARLOV AVE 1318 S KARLOV AVE 3412 W FLOURNOY ST 1216 S LAWNDALE AVE 1611 S LAWNDALE AVE 1611 S LAWNDALE AVE 1611 S LAWNDALE AVE 1611 S LAWNDALE AVE 1637 W DOUGLAS BLVD 1234 S HARDING AVE 1511 S KEELER AVE 1921 W ROOSEVELT RD 3551 W LEXINGTON ST 720 S KARLOV AVE 733 S KARLOV AVE 1249 S KARLOV AVE 1254 S KEELER AVE 1219 S KARLOV AVE 1275 TROY ST 4708 W FLOURNOY ST 1604 S PULASKI RD 1847 S HARDING AVE 1255 S KEELER AVE 1215 S TROY ST 4708 W FLOURNOY ST 1604 S PULASKI RD 1847 S HARDING AVE 1255 S CHRISTIANA AVE 1256 S ALBANY AVE 1255 S CHRISTIANA AVE 1256 S ALBANY AVE 1330 S KEDZIE AVE 1316 W 15TH PL 1300 S HARDING AVE 1541 S KILDARE AVE 1541 S KILDARE AVE 1541 S KILDARE AVE 1545 S KILDARE AVE 1546 S CHRISTIANA AVE 1957 S CHRISTIANA AVE 1957 S CHRISTIANA AVE 1957 S CHRISTIANA AVE 1957 S CHRISTIANA AVE 1933 S KEDZIE AVE 3021 W CULLERTON ST | Owned by City | RT-4 RT-4 RT-4 RT-4 RT-4 RT-4 RT-4 RT-3 RT-4 RT-4 RT-4 RT-4 RT-4 RT-5 M1-2 RT-4 RT-4 RT-4 RT-5 RT-4 RT-4 RT-6 RT-7 RT-4 RT-7 RT-7 RT-7 RT-7 RT-7 RT-7 RT-7 RT-7 | 24 NORTH LAWNDALE 24 NORTH LAWNDALE 24 RAST GARFIELD PARK 24 NORTH LAWNDALE 24 RAST GARFIELD PARK 24 WEST GARFIELD PARK 24 WEST GARFIELD PARK 24 WEST GARFIELD PARK 24 NORTH LAWNDALE 25 NORTH LAWNDALE 26 NORTH LAWNDALE 26 NORTH LAWNDALE 27 NORTH LAWNDALE 27 NORTH LAWNDALE 28 NORTH LAWNDALE 29 NORTH LAWNDALE 24 NORTH LAWNDALE 25 NORTH LAWNDALE 26 NORTH LAWNDALE 26 NORTH LAWNDALE 27 NORTH LAWNDALE 27 NORTH L | Verified Verified Verified Verified Verified Verified Verified Partially Verified Verified Unverified | 5/28/1998 - 11/14/1989 - 11/12/12001 - 3/31/1977 9/22/2000 - 11/9/1989 |
| 16-22-213-016-0000 16-13-104-020-0000 16-23-306-004-0000 16-23-306-004-0000 16-23-120-007-0000 16-23-120-007-0000 16-23-22-27-006-0000 16-23-202-045-0000 16-13-413-006-0000 16-15-413-006-0000 16-15-413-006-0000 16-15-413-006-0000 16-15-413-006-0000 16-15-413-006-0000 16-15-413-006-0000 16-15-413-006-0000 16-15-30-016-0000 16-15-30-016-0000 16-15-30-016-0000 16-15-30-016-0000 16-15-30-016-0000 16-15-30-016-0000 16-23-107-0000 16-23-107-0000 16-23-107-0000 16-23-107-017-0000 16-23-107-017-0000 16-23-107-017-0000 16-23-107-017-0000 16-23-107-017-0000 16-23-107-017-0000 16-23-107-017-0000 16-23-107-017-0000 16-23-107-017-0000 16-23-107-017-0000 16-23-107-017-0000 16-23-107-017-0000 16-23-107-017-0000 16-23-107-017-0000 16-23-13-01-01000 16-23-128-034-0000 16-23-128-034-0000 16-23-128-034-0000 16-23-128-034-0000 16-23-128-034-0000 16-23-128-034-0000 16-23-33-7-042-0000 16-23-33-7-042-0000 16-23-33-7-042-0000 16-23-33-7-042-0000 16-23-33-7-042-0000 16-23-33-0000 16-23-33-0000 16-23-30-0000 16-23-30-0000 16-23-30-0000 16-23-30-0000 16-23-30-0000 16-23-30-0000 16-23-30-00000 16-23-30-00000 16-23-30-00000 16-23-30-00000 16-23-30-00000 16-23-30-00000 16-23-30-00000 16-23-30-00000 16-23-30-00000 16-23-30-000000 16-23-30-00000000000000000000000000000000 | 3544 W DOUGLAS BLVD 1338 S KARLOV AVE 3412 W FLOURNOY ST 1216 S LAWNDALE AVE 1611 S LAWNDALE AVE 1611 S LAWNDALE AVE 1637 W DOUGLAS BLVD 1234 S HARDING AVE 1511 S KEELER AVE 3921 W ROOSEVELT RD 4257 W ROOSEVELT RD 4257 W ROOSEVELT RD 4257 W ROOSEVELT RD 4258 KARLOV AVE 1235 S KARLOV AVE 1249 S KIBBOURN AVE 1254 S KEELER AVE 1219 S KARLOV AVE 1254 S KEELER AVE 1219 S KARLOV AVE 1217 S TROY ST 4709 W HARRISON ST 4708 W FLOURNOY ST 1604 S PULASKI RD 3853 W FLOURNOY ST 1225 S AVE 1245 S INDEPENDENCE BLVD 1211 S PULASKI RD 1847 S HARDING AVE 1555 S CHRISTIANA AVE 1256 S ALBANY AVE 1530 S KEDZIE AVE 1316 W 15TH PL 1310 S HARDING AVE 1545 S KILDARE AVE 1546 S CHRISTIANA AVE 1941 S CENTRAL PARK AVE 1943 S KEDZIE AVE | Owned by City | RT-4 RT-4 RT-4 RT-4 RT-4 RT-4 RT-4 RT-4 | 24 NORTH LAWNDALE 24 NORTH LAWNDALE 24 RAST GARFIELD PARK 24 NORTH LAWNDALE | Verified Verified Verified Verified Verified Verified Verified Partially Verified Verified Unverified | 5/28/1998 - 11/14/1989 - 11/12/12001 - 3/31/1977 9/22/2000 - 11/9/1989 |

8/8/2017

| 16-24-305-019-0000 | 1919 S ALBANY AVE | Owned by City - | RT-4 | 24 SOUTH LAWNDALE | Verified | 2/20/1998 - |
|------------------------------------------------------------------------------------------------------------|------------------------------------------------------------------------------------------------------------|---------------------------------------------------------------------------------|------------------------------|-------------------------------------------------------------------------|----------------------------------------------------------------------------------------------|--------------|
| 16-23-422-025-0000 | 1908 S KEDZIE AVE | Owned by City - | B3-2 | 24 NORTH LAWNDALE | Unverified - | - |
| 16-23-410-014-0000 | 3400 W OGDEN AVE | Owned by City - | C1-2 | 24 NORTH LAWNDALE | Unverified - | - |
| 16-23-406-023-0000 | 1620 S SAWYER AVE | Owned by City - | RT-4 | 24 NORTH LAWNDALE | Unverified - | = |
| 16-23-226-019-0000 16-23-303-003-0000 | 1551 S HOMAN AVE 1607 S AVERS AVE | Owned by City - | RT-4 RT-4 | 24 NORTH LAWNDALE 24 NORTH LAWNDALE | Unverified - Unverified - | - |
| 16-23-104-019-0000 | 1214 S LAWNDALE AVE | Owned by City - Owned by City - | B3-2 | 24 NORTH LAWNDALE | Unverified - | |
| 16-23-105-016-0000 | 1241 S LAWNDALE AVE | Owned by City - | RT-4 | 24 NORTH LAWNDALE | Unverified - | = |
| 16-23-306-001-0000 | 1601 S LAWNDALE AVE | Owned by City - | B3-2 | 24 NORTH LAWNDALE | Unverified - | - |
| 16-24-101-041-0000 | 1254 S ALBANY AVE | Owned by City - | RM-5 | 24 NORTH LAWNDALE | Unverified - | - |
| 16-14-307-029-0000 | 719 S INDEPENDENCE BLVD | Owned by City - | RM-5 | 24 EAST GARFIELD PARK | Verified | 12/24/1975 - |
| 16-23-214-023-0000 | 1432 S DRAKE AVE | Owned by City - | RT-4 | 24 NORTH LAWNDALE | Unverified - | = |
| 16-24-103-002-0000 | 1303 S TROY ST | Owned by City - | RM-5 | 24 NORTH LAWNDALE | Unverified - | - |
| 16-23-403-029-0000 | 1624 S HOMAN AVE 3955 W POLK ST | Owned by City - | RT-4 | 24 NORTH LAWNDALE | Unverified - Verified | 1/29/1999 - |
| 16-14-313-003-0000 16-15-411-001-0000 | 4127 W FIFTH AVE | Owned by City - Owned by City - | C1-2 RT-4 | 24 WEST GARFIELD PARK 24 WEST GARFIELD PARK | Verified | 11/15/2012 - |
| 16-23-219-033-0000 | 1448 S SPAULDING AVE | Owned by City - | RT-4 | 24 NORTH LAWNDALE | Partially Verified - | - |
| 16-24-104-011-0000 | 3148 W 15TH ST | Owned by City - | B3-2 | 24 NORTH LAWNDALE | Partially Verified - | - |
| 16-23-218-004-0000 | 3351 W DOUGLAS BLVD | Owned by City - | RT-4 | 24 NORTH LAWNDALE | Partially Verified - | - |
| 16-24-103-021-0000 | 1312 S ALBANY AVE | Owned by City - | RM-5 | 24 NORTH LAWNDALE | Partially Verified - | - |
| 16-23-205-025-0000 | 1251 S CHRISTIANA AVE | Owned by City - | RT-4 | 24 NORTH LAWNDALE | Partially Verified - | - |
| 16-24-101-020-0000 | 1239 S TROY ST | Owned by City - | RM-5 | 24 NORTH LAWNDALE | Verified | 3/6/1986 - |
| 16-24-101-015-0000 | 1227 S TROY ST | Owned by City - | RM-5 | 24 NORTH LAWNDALE | Verified | 11/13/1974 - |
| 16-23-415-065-0000 | 1928 S DRAKE AVE | Owned by City - | RT-4 RT-4 | 24 NORTH LAWNDALE | Partially Verified - Partially Verified - | - |
| 16-23-420-039-0000 16-14-307-004-0000 | 1948 S SPAULDING AVE 719 S INDEPENDENCE BLVD | Owned by City - Owned by City - | RM-5 | 24 NORTH LAWNDALE 24 EAST GARFIELD PARK | Partially Verified - Verified | 12/24/1975 - |
| 16-24-301-057-0000 | 1875 S KEDZIE AVE | Owned by City - | B3-2 | 24 NORTH LAWNDALE | Partially Verified - | - |
| 16-23-414-012-0000 | 1825 S SAWYER AVE | Owned by City - | RT-4 | 24 NORTH LAWNDALE | Partially Verified - | - |
| 16-23-406-016-0000 | 1639 S SPAULDING AVE | Owned by City - | RT-4 | 24 NORTH LAWNDALE | Partially Verified - | - |
| 16-23-217-024-0000 | 1442 S HOMAN AVE | Owned by City - | RT-4 | 24 NORTH LAWNDALE | Verified | 1/14/2002 - |
| 16-13-325-032-0000 | 1136 S ALBANY AVE | Owned by City - | RT-4 | 24 NORTH LAWNDALE | Unverified - | - |
| 16-15-400-030-0000 | 4302 W FLOURNOY ST | Owned by City - | RS-3 | 24 WEST GARFIELD PARK | Unverified - | - |
| 16-15-402-001-0000 | 4359 W LEXINGTON ST | Owned by City - | RS-3 | 24 WEST GARFIELD PARK | Unverified - | - |
| 16-15-407-007-0000 | 4041 W HARRISON ST 3354 W POLK ST | Owned by City - | RT-4 | 24 WEST GARFIELD PARK | Unverified - Verified | 8/20/2009 - |
| 16-14-410-037-0000 16-13-308-007-0000 | 751 S KEDZIE AVE | Owned by City - Owned by City - | PD 535 RT-4 | 24 EAST GARFIELD PARK 24 EAST GARFIELD PARK | Unverified - | 8/20/2009 - |
| 16-15-412-048-0000 | 716 S PULASKI RD | Owned by City - | B3-2 | 24 WEST GARFIELD PARK | Unverified - | - - |
| 16-22-109-006-0000 | 1415 S KILBOURN AVE | Owned by City - | RT-4 | 24 NORTH LAWNDALE | Unverified - | - |
| 16-15-415-003-0000 | 4325 W FIFTH AVE | Owned by City - | PD 1351 | 24 NORTH LAWNDALE | Unverified - | - |
| 16-14-327-031-0000 | 1138 S INDEPENDENCE BLVD | Owned by City - | RT-4 | 24 NORTH LAWNDALE | Unverified - | - |
| 16-14-328-052-0000 | 3634 W ROOSEVELT RD | Owned by City - | C1-2 | 24 NORTH LAWNDALE | Unverified - | - |
| 16-14-328-053-0000 | 3632 W ROOSEVELT RD | Owned by City - | C1-2 | 24 NORTH LAWNDALE | Unverified - | - |
| 16-24-102-008-0000 16-22-110-014-0000 | 1319 S KEDZIE AVE 1441 S KENNETH AVE | Owned by City - Owned by City - | B3-3 RT-4 | 24 NORTH LAWNDALE 24 NORTH LAWNDALE | Unverified - Unverified - | - |
| 16-22-110-039-0000 | 1442 S KOSTNER AVE | Owned by City - | RT-4 | 24 NORTH LAWNDALE | Unverified - | - |
| 16-22-115-031-0000 | 1536 S KILBOURN AVE | Owned by City - | RT-4 | 24 NORTH LAWNDALE | Unverified - | - |
| 16-22-412-037-0000 | 1840 S KOMENSKY AVE | Owned by City - | RT-4 | 24 NORTH LAWNDALE | Unverified - | - |
| 16-22-413-034-0000 | 1830 S PULASKI RD | Owned by City - | C1-2 | 24 NORTH LAWNDALE | Unverified - | - |
| 16-15-312-009-0000 | 4741 W ARTHINGTON ST | Owned by City - | M1-2 | 24 AUSTIN | Unverified - | 11/18/1992 - |
| 16-22-209-035-0000 16-14-323-012-0000 | 4308 W 14TH ST 3945 W FILLMORE ST | Owned by City - Owned by City - | RT-4 RT-4 | 24 NORTH LAWNDALE 24 NORTH LAWNDALE | Verified Unverified - | 11/18/1992 - |
| 16-14-406-023-0000 | 3303 W FLOURNOY ST | Owned by City - | RT-4 | 24 EAST GARFIELD PARK | Unverified - | - |
| 16-22-213-027-0000 | 1331 S KEDVALE AVE | Owned by City - | RT-4 | 24 NORTH LAWNDALE | Verified | 1/3/2002 - |
| 16-24-311-018-0000 | 2130 S ALBANY AVE | Owned by City - | M1-2 | 24 SOUTH LAWNDALE | Unverified - | = |
| 16-24-105-029-0000 | 1502 S ALBANY AVE | Owned by City - | RM-5 | 24 NORTH LAWNDALE | Unverified - | - |
| 16-22-219-011-0000 | 1429 S KEELER AVE | Owned by City - | RT-4 | 24 NORTH LAWNDALE | Verified | 7/17/2003 - |
| 16-14-427-038-0000 16-14-500-029-0000 | 3406 W ROOSEVELT RD 3407 W HARRISON ST | Owned by City - | B3-2 M1-3 | 24 NORTH LAWNDALE 24 EAST GARFIELD PARK | Unverified - Unverified - | = |
| 16-23-210-012-0000 | 1300 S CHRISTIANA AVE | Owned by City - Owned by City Y | RT-4 | 24 NORTH LAWNDALE | Partially Verified - | - - |
| 16-22-220-005-0000 | 1411 S KEDVALE AVE | Owned by City - | RT-4 | 24 NORTH LAWNDALE | Unverified - | - |
| 16-22-220-006-0000 | 1413 S KEDVALE AVE | Owned by City - | RT-4 | 24 NORTH LAWNDALE | Unverified - | - |
| 16-14-426-015-0000 | 3515 W GRENSHAW ST | Owned by City - | PD 793 | 24 NORTH LAWNDALE | Unverified - | - |
| 16-23-229-020-0000 | 1553 S SAWYER AVE | Owned by City - | RT-4 | 24 NORTH LAWNDALE | Unverified - | - |
| 16-23-326-021-0000 | 2134 S MILLARD AVE | Owned by City - | RT-4 | 24 NORTH LAWNDALE | Unverified - | - |
| 16-24-311-012-0000 | 2116 S ALBANY AVE | Owned by City - | M1-2 RT-4 | 24 SOUTH LAWNDALE | Unverified - | - |
| 16-23-320-019-0000 16-23-420-041-0000 | 1957 S AVERS AVE 1952 S SPAULDING AVE | Owned by City - Owned by City - | RT-4 | 24 NORTH LAWNDALE 24 NORTH LAWNDALE | Unverified - Unverified - | - |
| 16-23-327-041-0000 | 1910 S CENTRAL PARK AVE | Owned by City - | C1-2 | 24 NORTH LAWNDALE | Unverified - | - - |
| 16-23-417-016-0000 | 1949 S ST LOUIS AVE | Owned by City - | RT-4 | 24 NORTH LAWNDALE | Unverified - | - |
| 16-23-422-036-0000 | 1950 S KEDZIE AVE | Owned by City - | B3-2 | 24 NORTH LAWNDALE | Unverified - | - |
| 16-23-412-021-0000 | 1840 S SPAULDING AVE | Owned by City - | RT-4 | 24 NORTH LAWNDALE | Unverified - | - |
| 16-23-410-013-0000 | 3408 W OGDEN AVE | Owned by City - | C1-2 | 24 NORTH LAWNDALE | Verified | 7/20/1999 - |
| 16-23-309-002-0000 | 1807 S HARDING AVE | Owned by City - | RT-4 | 24 NORTH LAWNDALE | Unverified - | - |
| 16-23-404-053-0000 16-23-404-055-0000 | 3352 W OGDEN AVE 3348 W OGDEN AVE | Owned by City - Owned by City - | C1-2 C1-2 | 24 NORTH LAWNDALE 24 NORTH LAWNDALE | Unverified - Unverified - | - |
| 16-23-226-020-0000 | 1555 S HOMAN AVE | Owned by City - | B3-2 | 24 NORTH LAWNDALE 24 NORTH LAWNDALE | Unverified - | - |
| 16-15-425-005-0000 | 1155 S KOSTNER AVE | Owned by City - | PD 1352 | 24 NORTH LAWNDALE | Unverified - | - |
| 16-15-415-019-0000 | 4346 W GRENSHAW ST | Owned by City - | PD 1352 | 24 NORTH LAWNDALE | Unverified - | - |
| 16-15-416-025-0000 | 4220 W TAYLOR ST | Owned by City - | M1-2 | 24 WEST GARFIELD PARK | Unverified - | = |
| 16-24-104-010-0000 | 1433 S KEDZIE AVE | Owned by City - | B3-2 | 24 NORTH LAWNDALE | Unverified - | - |
| 16-23-220-004-0000 | 3245 W DOUGLAS BLVD | Owned by City - | RT-4 | 24 NORTH LAWNDALE | Unverified - | - |
| 16-23-220-009-0000 | 1419 S SPAULDING AVE | Owned by City - Owned by City - | RT-4 B3-2 | 24 NORTH LAWNDALE 24 NORTH LAWNDALE | Unverified - Unverified - | - |
| 16-23-221-026-0000 16-23-215-019-0000 | 1430 S KEDZIE AVE 1449 S DRAKE AVE | Owned by City - | RT-4 | 24 NORTH LAWNDALE | Unverified - | - |
| 16-14-426-006-0000 | 3559 W GRENSHAW ST | Owned by City - | RT-4 | 24 NORTH LAWNDALE | Verified | 1/27/1976 - |
| 16-22-215-025-0000 | 1314 S PULASKI RD | Owned by City - | C1-2 | 24 NORTH LAWNDALE | Verified | 3/14/2006 - |
| 16-23-228-034-0000 | 1532 S SAWYER AVE | Owned by City - | RT-4 | 24 NORTH LAWNDALE | Partially Verified - | - |
| 16-23-229-001-0000 | 1503 S SAWYER AVE | Owned by City - | RT-4 | 24 NORTH LAWNDALE | Partially Verified - | - |
| 16-24-104-019-0000 16-23-218-003-0000 | 3122 W 15TH ST 3353 W DOUGLAS BLVD | Owned by City - Owned by City - | RM-5 RT-4 | 24 NORTH LAWNDALE 24 NORTH LAWNDALE | Partially Verified - Partially Verified - | - |
| 16-24-100-026-0000 | 1255 S KEDZIE AVE | Owned by City - | B3-3 | 24 NORTH LAWNDALE | Partially Verified - | - |
| 16-23-416-078-0000 | 3508 W CERMAK RD | Owned by City - | C1-2 | 24 NORTH LAWNDALE | Verified | 3/1/1978 - |
| 16-24-304-001-0000 | 1903 S TROY ST | Owned by City - | RT-4 | 24 NORTH LAWNDALE | Verified | 11/22/1977 - |
| 16-23-105-034-0000 | 1246 S MILLARD AVE | Owned by City - | RT-4 | 24 NORTH LAWNDALE | Unverified - | - |
| 16-24-309-002-0000 | | Owned by City - | RT-4 | 24 SOUTH LAWNDALE | Partially Verified - | - |
| | 2003 S ALBANY AVE | | DT 1 | | | |
| 16-23-318-026-0000 | 1900 S SPRINGFIELD AVE | Owned by City - | RT-4 | 24 NORTH LAWNDALE | Partially Verified - | = |
| 16-23-318-026-0000 16-23-416-086-0000 | 1900 S SPRINGFIELD AVE 3500 W CERMAK RD | Owned by City - Owned by City - | RT-4 C1-2 RT-4 | 24 NORTH LAWNDALE | Partially Verified - | - - - |
| 16-23-318-026-0000 | 1900 S SPRINGFIELD AVE | Owned by City - Owned by City - | C1-2 | | Partially Verified - | - - - |
| 16-23-318-026-0000 16-23-416-086-0000 16-23-400-080-0000 16-23-409-026-0000 16-23-406-006-0000 | 1900 S SPRINGFIELD AVE 3500 W CERMAK RD 1832 S DRAKE AVE 3442 W OGDEN AVE 1615 S SPAULDING AVE | Owned by City - | C1-2 RT-4 C1-2 RT-4 | 24 NORTH LAWNDALE 24 NORTH LAWNDALE 24 NORTH LAWNDALE 24 NORTH LAWNDALE | Partially Verified - Partially Verified - Partially Verified - Partially Verified - | |
| 16-23-318-026-0000 16-23-416-086-0000 16-23-400-080-0000 16-23-409-026-0000 | 1900 S SPRINGFIELD AVE 3500 W CERMAK RD 1832 S DRAKE AVE 3442 W OGDEN AVE | Owned by City - Owned by City - Owned by City - Owned by City - | C1-2 RT-4 C1-2 | 24 NORTH LAWNDALE 24 NORTH LAWNDALE 24 NORTH LAWNDALE | Partially Verified - Partially Verified - Partially Verified - | 11/18/1991 - |

| 16-13-312-020-0000 | 3117 W POLK ST | Owned by City - | RT-4 | 24 EAST GARFIELD PARK | Unverified | - |
|------------------------------------------|------------------------------------------------------|------------------------------------|--------------------|-----------------------------------------|------------------------------------------|----------------------------|
| 16-13-325-017-0000 | 1143 S TROY ST | Owned by City - | B3-3 | 24 NORTH LAWNDALE | Unverified | - |
| 16-22-211-032-0000 16-22-212-033-0000 | 1326 S KEELER AVE 1322 S KEDVALE AVE | Owned by City - Owned by City - | RT-4 RT-4 | 24 NORTH LAWNDALE 24 NORTH LAWNDALE | Unverified Unverified | |
| 16-14-326-037-0000 | 3912 W ROOSEVELT RD | Owned by City - | C1-2 | 24 NORTH LAWNDALE | Unverified | |
| 16-23-303-001-0000 | 1601 S AVERS AVE | Owned by City - | B3-2 | 24 NORTH LAWNDALE | Verified | 12/31/1984 - |
| 16-13-308-020-0000 | 3121 W LEXINGTON ST | Owned by City - | RT-4 | 24 EAST GARFIELD PARK | Unverified | - |
| 16-22-109-002-0000 | 1405 S KILBOURN AVE | Owned by City - | RT-4 | 24 NORTH LAWNDALE 24 NORTH LAWNDALE | Unverified Unverified | - |
| 16-22-109-019-0000 16-15-415-013-0000 | 1451 S KILBOURN AVE 1121 S KOSTNER AVE | Owned by City - Owned by City - | RT-4 PD 1352 | 24 NORTH LAWNDALE 24 NORTH LAWNDALE | Unverified | |
| 16-14-310-039-0000 | 746 S INDEPENDENCE BLVD | Owned by City - | RM-5 | 24 WEST GARFIELD PARK | Unverified | - |
| 16-22-110-009-0000 | 1423 S KENNETH AVE | Owned by City - | RT-4 | 24 NORTH LAWNDALE | Unverified | |
| 16-22-110-013-0000 | 1439 S KENNETH AVE | Owned by City - | RT-4 | 24 NORTH LAWNDALE | Unverified | - |
| 16-15-300-007-0000 16-22-413-035-0000 | 4737 W HARRISON ST 1834 S PULASKI RD | Owned by City - Owned by City - | M1-2 C1-2 | 24 AUSTIN 24 NORTH LAWNDALE | Unverified Unverified | |
| 16-15-310-038-0000 | 4714 W ARTHINGTON ST | Owned by City - | M1-2 | 24 AUSTIN | Unverified | - |
| 16-22-206-026-0000 | 1234 S KOMENSKY AVE | Owned by City - | RT-4 | 24 NORTH LAWNDALE | Unverified | - |
| 16-14-305-023-0000 | 717 S PULASKI RD | Owned by City - | B3-2 | 24 WEST GARFIELD PARK | Unverified | - |
| 16-22-200-025-0000 | 1255 S KOSTNER AVE | Owned by City - | RT-4 | 24 NORTH LAWNDALE | Unverified | - |
| 16-15-325-004-0000 16-14-401-039-0000 | 4458 W FILLMORE ST 3451 W HARRISON ST | Owned by City - Owned by City - | M2-3 M1-3 | 24 NORTH LAWNDALE 24 EAST GARFIELD PARK | Unverified Verified | 2/12/2019 - |
| 16-24-303-001-0000 | 1901 S KEDZIE AVE | Owned by City - | B3-2 | 24 NORTH LAWNDALE | Unverified | |
| 16-24-106-003-0000 | 1549 S KEDZIE AVE | Owned by City - | B3-2 | 24 NORTH LAWNDALE | Unverified | |
| 16-23-227-005-0000 | 1515 S CHRISTIANA AVE | Owned by City - | RT-4 | 24 NORTH LAWNDALE | Unverified | |
| 16-23-219-032-0000 16-24-105-017-0000 | 1446 S SPAULDING AVE 3121 W 15TH ST | Owned by City - | RT-4 RM-5 | 24 NORTH LAWNDALE 24 NORTH LAWNDALE | Unverified Verified | 12/29/1999 - |
| 16-14-403-039-0000 | 3200 W FLOURNOY ST | Owned by City - Owned by City - | B3-2 | 24 EAST GARFIELD PARK | Verified | 6/30/1971 - |
| 16-22-225-023-0000 | 1516 S TRIPP AVE | Owned by City - | RT-4 | 24 NORTH LAWNDALE | Unverified | |
| 16-22-227-032-0000 | 1538 S KEDVALE AVE | Owned by City - | RT-4 | 24 NORTH LAWNDALE | Unverified | |
| 16-14-426-024-0000 | 3544 W ROOSEVELT RD | Owned by City - | M1-1 | 24 NORTH LAWNDALE | Unverified | - |
| 16-15-427-028-0000 16-23-317-010-0000 | 4142 W ROOSEVELT RD 2123 S PULASKI RD | Owned by City - | C1-2 B3-2 | 24 NORTH LAWNDALE 24 NORTH LAWNDALE | Unverified Verified | 3/12/2012 - |
| 16-23-424-011-0000 | 2127 S TRUMBULL AVE | Owned by City - Owned by City - | RT-4 | 24 SOUTH LAWNDALE | Unverified | 3/12/2012 - |
| 16-23-418-047-0000 | 1934 S HOMAN AVE | Owned by City - | RT-4 | 24 NORTH LAWNDALE | Unverified | _ |
| 16-24-309-001-0000 | 2001 S ALBANY AVE | Owned by City - | RT-4 | 24 SOUTH LAWNDALE | Verified | 1/14/2002 - |
| 16-24-305-018-0000 | 1915 S ALBANY AVE | Owned by City - | RT-4 | 24 SOUTH LAWNDALE | Verified | 6/10/1997 - |
| 16-23-310-043-0000 | 3846 W 19TH ST 1858 S KEDZIE AVE | Owned by City - | RT-4 B3-2 | 24 NORTH LAWNDALE | Unverified | - |
| 16-23-414-042-0000 16-23-410-009-0000 | 3418 W OGDEN AVE | Owned by City - Owned by City - | C1-2 | 24 NORTH LAWNDALE 24 NORTH LAWNDALE | Unverified Unverified | |
| 16-23-410-002-0000 | 1819 S TRUMBULL AVE | Owned by City - | RT-4 | 24 NORTH LAWNDALE | Unverified | - |
| 16-23-404-056-0000 | 3344 W OGDEN AVE | Owned by City - | C1-2 | 24 NORTH LAWNDALE | Unverified | |
| 16-23-409-011-0000 | 1804 S TRUMBULL AVE | Owned by City - | RT-4 | 24 NORTH LAWNDALE | Verified | 11/21/1985 - |
| 16-23-404-049-0000 | 1660 S CHRISTIANA AVE | Owned by City - | RT-4 | 24 NORTH LAWNDALE | Unverified | - |
| 16-23-404-008-0000 16-23-404-030-0000 | 1621 S HOMAN AVE 1608 S CHRISTIANA AVE | Owned by City - Owned by City - | RT-4 RT-4 | 24 NORTH LAWNDALE 24 NORTH LAWNDALE | Unverified Unverified | |
| 16-14-422-008-0000 | 3533 W FILLMORE ST | Owned by City - | M1-2 | 24 NORTH LAWNDALE | Unverified | - |
| 16-15-424-019-0000 | 4054 W GRENSHAW ST | Owned by City - | RT-4 | 24 NORTH LAWNDALE | Unverified | |
| 16-15-425-004-0000 | 1153 S KOSTNER AVE | Owned by City - | PD 1352 | 24 NORTH LAWNDALE | Unverified | - |
| 16-15-425-012-0000 16-15-415-021-0000 | 4332 W ROOSEVELT RD 4346 W GRENSHAW ST | Owned by City - Owned by City - | PD 1352 PD 1352 | 24 NORTH LAWNDALE 24 NORTH LAWNDALE | Unverified Unverified | - |
| 16-15-417-027-0000 | 4142 W TAYLOR ST | Owned by City - | M1-1 | 24 WEST GARFIELD PARK | Unverified | |
| 16-24-103-025-0000 | 1322 S ALBANY AVE | Owned by City - | RM-5 | 24 NORTH LAWNDALE | Unverified | - |
| 16-23-300-018-0000 | 1645 S PULASKI RD | Owned by City - | C1-2 | 24 NORTH LAWNDALE | Unverified | |
| 16-23-223-021-0000 | 1557 S DRAKE AVE | Owned by City - | B3-2 | 24 NORTH LAWNDALE | Unverified | - |
| 16-24-301-006-0000 16-23-305-021-0000 | 3157 W OGDEN AVE 1659 S RIDGEWAY AVE | Owned by City - Owned by City - | B3-2 RT-4 | 24 NORTH LAWNDALE 24 NORTH LAWNDALE | Unverified Unverified | |
| 16-24-101-022-0000 | 1245 S TROY ST | Owned by City - | RM-5 | 24 NORTH LAWNDALE | Verified | 3/15/1990 - |
| 16-23-213-003-0000 | 1311 S SAWYER AVE | Owned by City - | RT-4 | 24 NORTH LAWNDALE | Unverified | |
| 16-23-117-020-0000 | 1459 S AVERS AVE | Owned by City - | RT-4 | 24 NORTH LAWNDALE | Unverified | |
| 16-23-214-022-0000 | 1428 S DRAKE AVE | Owned by City - | RT-4 | 24 NORTH LAWNDALE | Unverified | - |
| 16-23-215-009-0000 16-22-215-001-0000 | 1431 S DRAKE AVE 1301 S KOMENSKY AVE | Owned by City - Owned by City - | RT-4 RT-4 | 24 NORTH LAWNDALE 24 NORTH LAWNDALE | Unverified Verified | 12/15/1978 - |
| 16-23-123-023-0000 | 1516 S SPRINGFIELD AVE | Owned by City - | RT-4 | 24 NORTH LAWNDALE | Verified | 7/6/1976 - |
| 16-23-227-008-0000 | 1521 S CHRISTIANA AVE | Owned by City - | RT-4 | 24 NORTH LAWNDALE | Partially Verified | |
| 16-23-220-028-0000 | 1440 S SAWYER AVE | Owned by City - | RT-4 | 24 NORTH LAWNDALE | Partially Verified | - |
| 16-23-211-029-0000 16-24-101-024-0000 | 3312 W DOUGLAS BLVD 1249 S TROY ST | Owned by City - Owned by City - | RT-4 RM-5 | 24 NORTH LAWNDALE 24 NORTH LAWNDALE | Partially Verified Verified | 4/19/1986 - |
| 16-24-101-019-0000 | 1237 S TROY ST | Owned by City - | RM-5 | 24 NORTH LAWNDALE | Verified | 1/28/1980 - |
| 16-23-104-004-0000 | 1213 S INDEPENDENCE BLVD | Owned by City - | RT-4 | 24 NORTH LAWNDALE | Verified | 6/13/1995 - |
| 16-15-415-001-0000 | 4353 W FIFTH AVE | Owned by City - | PD 1351 | 24 NORTH LAWNDALE | Verified | 8/18/1998 - |
| 16-13-325-043-0000 | 3108 W ROOSEVELT RD | Owned by City - | B3-3 | 24 NORTH LAWNDALE | Partially Verified | 2/28/1969 - |
| 16-23-421-036-0000 16-23-417-038-0000 | 1938 S SAWYER AVE 1920 S TRUMBULL AVE | Owned by City - Owned by City - | RT-4 RT-4 | 24 NORTH LAWNDALE 24 NORTH LAWNDALE | Partially Verified Partially Verified | |
| 16-23-416-049-0000 | 1956 S ST LOUIS AVE | Owned by City - | RT-4 | 24 NORTH LAWNDALE | Partially Verified | |
| 16-23-418-053-0000 | 1952 S HOMAN AVE | Owned by City - | RT-4 | 24 NORTH LAWNDALE | Partially Verified | - |
| 16-23-400-037-0000 | 1837 S CENTRAL PARK AVE | Owned by City - | RT-4 | 24 NORTH LAWNDALE | Partially Verified | - |
| 16-23-400-082-0000 16-23-309-010-0000 | 1836 S DRAKE AVE 1825 S HARDING AVE | Owned by City - Owned by City - | RT-4 RT-4 | 24 NORTH LAWNDALE 24 NORTH LAWNDALE | Partially Verified Partially Verified | |
| 16-23-312-033-0000 | 1816 S RIDGEWAY AVE | Owned by City - | RT-4 | 24 NORTH LAWNDALE | Partially Verified | - |
| 16-23-414-014-0000 | 1829 S SAWYER AVE | Owned by City - | RT-4 | 24 NORTH LAWNDALE | Partially Verified | |
| 16-23-406-015-0000 | 1637 S SPAULDING AVE | Owned by City - | RT-4 | 24 NORTH LAWNDALE | Partially Verified | |
| 16-22-219-006-0000 | 1413 S KEELER AVE | Owned by City - | RT-4 | 24 NORTH LAWNDALE 24 NORTH LAWNDALE | Partially Verified | 4/2/1970 - |
| 16-23-403-025-0000 16-14-422-023-0000 | 1608 S HOMAN AVE 3512 W GRENSHAW ST | Owned by City - Owned by City - | RT-4 RT-4 | 24 NORTH LAWNDALE 24 NORTH LAWNDALE | Partially Verified Verified | 4/19/1972 - 3/22/1991 - |
| 16-13-325-026-0000 | 1120 S ALBANY AVE | Owned by City - | RT-4 | 24 NORTH LAWNDALE | Unverified | ,, |
| 16-23-101-007-0000 | 3907 W ROOSEVELT RD | Owned by City - | B3-2 | 24 NORTH LAWNDALE | Unverified | - |
| 16-14-308-022-0000 | 3652 W LEXINGTON ST | Owned by City - | RT-4 | 24 EAST GARFIELD PARK | Unverified | - |
| 16-14-326-003-0000 16-22-107-025-0000 | 3951 W GRENSHAW ST 1319 S KILBOURN AVE | Owned by City - Owned by City - | C1-2 M2-3 | 24 NORTH LAWNDALE 24 NORTH LAWNDALE | Unverified Verified | 6/3/1999 - |
| 16-22-109-001-0000 | 1403 S KILBOURN AVE | Owned by City - | RT-4 | 24 NORTH LAWNDALE | Unverified | |
| 16-22-109-020-0000 | 1453 S KILBOURN AVE | Owned by City - | RT-4 | 24 NORTH LAWNDALE | Unverified | - |
| 16-15-414-004-0000 | 809 S KARLOV AVE | Owned by City - | RS-3 | 24 WEST GARFIELD PARK | Unverified | - |
| 16-22-213-011-0000 | 1326 S KARLOV AVE | Owned by City - | RT-4 | 24 NORTH LAWNDALE | Unverified | - |
| 16-14-328-002-0000 16-14-328-003-0000 | 1139 S INDEPENDENCE BLVD 1141 S INDEPENDENCE BLVD | Owned by City - Owned by City - | RT-4 RT-4 | 24 NORTH LAWNDALE 24 NORTH LAWNDALE | Unverified Unverified | |
| 16-23-212-011-0000 | 1327 S SPAULDING AVE | Owned by City - | RT-4 | 24 NORTH LAWNDALE | Unverified | - |
| 16-24-100-024-0000 | 1251 S KEDZIE AVE | Owned by City - | B3-3 | 24 NORTH LAWNDALE | Unverified | - |
| 16-24-100-011-0000 | 1219 S KEDZIE AVE | Owned by City - | B3-3 | 24 NORTH LAWNDALE | Unverified | - |
| 16-22-110-015-0000 | 1443 S KENNETH AVE | Owned by City - | RT-4 M1-2 | 24 NORTH LAWNDALE 24 AUSTIN | Unverified Unverified | - |
| 16-15-300-038-0000 16-22-116-011-0000 | 608 S KILPATRICK AVE 1527 S KILBOURN AVE | Owned by City - Owned by City - | RT-4 | 24 NORTH LAWNDALE | Unverified | |
| | | , | | | | |

| 46 22 206 020 0000 | 4353 C KARLOV AVE | Ownered by City | DT 4 | 24 NORTH ANADALE | Manifilad | 2/40/4004 |
|------------------------------------------|-----------------------------------------------|------------------------------------|--------------|--------------------------------------------|------------------------------------------|----------------------------|
| 16-22-206-020-0000 16-23-100-004-0000 | 1253 S KARLOV AVE 3949 W ROOSEVELT RD | Owned by City - Owned by City - | RT-4 B3-2 | 24 NORTH LAWNDALE 24 NORTH LAWNDALE | Verified Unverified | 3/19/1991 - |
| 16-15-117-015-0000 | 4634 W VAN BUREN ST | Owned by City - Owned by City - | M1-2 | 24 AUSTIN | Unverified | |
| 16-15-117-022-0000 | 4616 W VAN BUREN ST | Owned by City - | M1-2 | 24 AUSTIN | Unverified | _ |
| 16-14-404-021-0000 | 3517 W FLOURNOY ST | Owned by City - | RT-4 | 24 EAST GARFIELD PARK | Unverified | _ |
| 16-22-200-024-0000 | 1253 S KOSTNER AVE | Owned by City - | RT-4 | 24 NORTH LAWNDALE | Unverified | |
| 16-22-200-026-0000 | 1259 S KOSTNER AVE | Owned by City - | RT-4 | 24 NORTH LAWNDALE | Unverified | |
| 20-07-404-043-0000 | 3451 W HARRISON ST | Owned by City - | M1-3 | 24 EAST GARFIELD PARK | Verified | 2/12/2019 - |
| 16-23-113-001-0000 | 1303 S MILLARD AVE | Owned by City - | RT-4 | 24 NORTH LAWNDALE | Partially Verified | 2/9/1976 - |
| 16-24-106-011-0000 16-22-404-019-0000 | 3147 W 15TH PL 1631 S KEELER AVE | Owned by City - | RM-5 RS-3 | 24 NORTH LAWNDALE 24 NORTH LAWNDALE | Unverified Verified | 1/23/2006 - |
| 16-22-404-019-0000 | 1554 S KOLIN AVE | Owned by City - Owned by City - | RT-4 | 24 NORTH LAWNDALE 24 NORTH LAWNDALE | Unverified | 1/23/2006 - |
| 16-22-224-014-0000 | 1543 S KOLIN AVE | Owned by City - | RT-4 | 24 NORTH LAWNDALE | Unverified | _ |
| 16-22-225-006-0000 | 1519 S KILDARE AVE | Owned by City - | RT-4 | 24 NORTH LAWNDALE | Unverified | _ |
| 16-22-219-026-0000 | 1422 S KEDVALE AVE | Owned by City - | RT-4 | 24 NORTH LAWNDALE | Unverified | _ |
| 16-22-219-028-0000 | 1430 S KEDVALE AVE | Owned by City - | RT-4 | 24 NORTH LAWNDALE | Unverified | _ |
| 16-14-426-002-0000 | 1137 S CENTRAL PARK AVE | Owned by City - | RT-4 | 24 NORTH LAWNDALE | Unverified | |
| 16-14-426-014-0000 | 3521 W GRENSHAW ST | Owned by City - | PD 793 | 24 NORTH LAWNDALE | Unverified | |
| 16-14-426-018-0000 | 1136 S ST LOUIS AVE | Owned by City - | PD 793 | 24 NORTH LAWNDALE | Unverified | |
| 16-23-126-033-0000 | 3732 W 16TH ST | Owned by City - | B3-2 | 24 NORTH LAWNDALE | Unverified | |
| 16-23-128-014-0000 | 1539 S LAWNDALE AVE | Owned by City - | RT-4 | 24 NORTH LAWNDALE | Unverified | |
| 16-23-129-038-0000 | 1548 S CENTRAL PARK AVE | Owned by City - | RT-4 | 24 NORTH LAWNDALE | Unverified | |
| 16-23-408-030-0000 | 1828 S ST LOUIS AVE | Owned by City - | RT-4 | 24 NORTH LAWNDALE | Verified | 6/15/1988 - |
| 16-23-425-011-0000 | 2127 S HOMAN AVE | Owned by City - | RT-4 RT-4 | 24 SOUTH LAWNDALE | Unverified | |
| 16-23-416-052-0000 16-23-322-034-0000 | 2102 S ST LOUIS AVE 3748 W OGDEN AVE | Owned by City - Owned by City - | C1-2 | 24 NORTH LAWNDALE 24 NORTH LAWNDALE | Unverified Unverified | |
| 16-23-418-052-0000 | 1950 S HOMAN AVE | Owned by City - | RT-4 | 24 NORTH LAWNDALE | Unverified | |
| 16-24-309-006-0000 | 2021 S ALBANY AVE | Owned by City - | M1-2 | 24 SOUTH LAWNDALE | Unverified | |
| 16-24-309-005-0000 | 2019 S ALBANY AVE | Owned by City - | M1-2 | 24 SOUTH LAWNDALE | Unverified | _ |
| 16-23-320-009-0000 | 1927 S AVERS AVE | Owned by City - | RT-4 | 24 NORTH LAWNDALE | Unverified | _ |
| 16-24-303-014-0000 | 1935 S KEDZIE AVE | Owned by City - | B3-2 | 24 NORTH LAWNDALE | Unverified | |
| 16-24-304-011-0000 | 1923 S TROY ST | Owned by City - | RT-4 | 24 NORTH LAWNDALE | Unverified | |
| 16-24-303-027-0000 | 1916 S TROY ST | Owned by City - | RT-4 | 24 NORTH LAWNDALE | Verified | 2/2/1998 - |
| 16-23-308-038-0000 | 1852 S HARDING AVE | Owned by City - | RT-4 | 24 NORTH LAWNDALE | Unverified | |
| 16-23-408-042-0000 | 3510 W OGDEN AVE | Owned by City - | C1-2 | 24 NORTH LAWNDALE | Unverified | |
| 16-23-408-017-0000 | 1847 S DRAKE AVE | Owned by City - | RT-4 | 24 NORTH LAWNDALE | Unverified | |
| 16-23-308-023-0000 | 1808 S HARDING AVE | Owned by City - | RT-4 | 24 NORTH LAWNDALE | Unverified | |
| 16-23-407-001-0000 | 1601 S SAWYER AVE | Owned by City - | B3-2 | 24 NORTH LAWNDALE | Unverified | |
| 16-23-227-022-0000 | 1557 S CHRISTIANA AVE | Owned by City - | B3-2 | 24 NORTH LAWNDALE | Unverified | |
| 16-14-422-017-0000 | 3534 W GRENSHAW ST | Owned by City - | RT-4 | 24 NORTH LAWNDALE | Unverified | |
| 16-23-303-005-0000 | 1613 S AVERS AVE | Owned by City - | RT-4 RT-4 | 24 NORTH LAWNDALE | Unverified | |
| 16-23-208-002-0000 16-23-114-025-0000 | 1321 S CENTRAL PARK AVE 1418 S HARDING AVE | Owned by City - Owned by City - | RT-4 | 24 NORTH LAWNDALE 24 NORTH LAWNDALE | Unverified Unverified | |
| 16-23-209-032-0000 | 1332 S HOMAN AVE | Owned by City - Owned by City - | RT-4 | 24 NORTH LAWNDALE | Unverified | |
| 16-24-101-023-0000 | 1247 S TROY ST | Owned by City - | RM-5 | 24 NORTH LAWNDALE | Verified | 1/14/2001 - |
| 16-23-201-017-0000 | 1229 S ST LOUIS AVE | Owned by City - | RT-4 | 24 NORTH LAWNDALE | Unverified | |
| 16-23-106-009-0000 | 1215 S MILLARD AVE | Owned by City - | B3-2 | 24 NORTH LAWNDALE | Unverified | |
| 16-24-101-026-0000 | 1257 S TROY ST | Owned by City - | RM-5 | 24 NORTH LAWNDALE | Unverified | |
| 16-24-103-001-0000 | 1301 S TROY ST | Owned by City - | RM-5 | 24 NORTH LAWNDALE | Unverified | |
| 16-24-103-023-0000 | 1318 S ALBANY AVE | Owned by City - | RM-5 | 24 NORTH LAWNDALE | Verified | 10/15/2004 - |
| 16-15-412-005-0000 | 4047 W FIFTH AVE | Owned by City - | RT-4 | 24 WEST GARFIELD PARK | Verified | 11/9/2001 - |
| 16-24-103-029-0000 | 1336 S ALBANY AVE | Owned by City - | RM-5 | 24 NORTH LAWNDALE | Verified | 3/22/1991 - |
| 16-22-106-005-0000 | 1256 S KILBOURN AVE | Owned by City - | M2-3 | 24 NORTH LAWNDALE | Verified | 2/27/2003 - |
| 16-23-227-026-0000 | 1514 S SPAULDING AVE | Owned by City - | RT-4 | 24 NORTH LAWNDALE | Partially Verified | |
| 16-23-221-028-0000 | 1434 S KEDZIE AVE | Owned by City - | B3-2 | 24 NORTH LAWNDALE | Partially Verified | |
| 16-23-221-027-0000 | 1432 S KEDZIE AVE | Owned by City - | B3-2 | 24 NORTH LAWNDALE | | |
| 16-23-220-010-0000 | 1421 S SPAULDING AVE | Owned by City - | RT-4 | 24 NORTH LAWNDALE | Partially Verified | |
| 16-23-219-008-0000 16-24-102-007-0000 | 1419 S CHRISTIANA AVE 1315 S KEDZIE AVE | Owned by City - Owned by City - | RT-4 B3-3 | 24 NORTH LAWNDALE 24 NORTH LAWNDALE | Partially Verified Partially Verified | |
| 16-22-205-043-0000 | 1254 S KARLOV AVE | Owned by City - | RT-4 | 24 NORTH LAWNDALE | Verified | 2/28/1978 - |
| 16-23-410-010-0000 | 3414 W OGDEN AVE | Owned by City - | C1-2 | 24 NORTH LAWNDALE | Verified | 11/5/1996 - |
| 16-22-227-001-0000 | 1501 S KEELER AVE | Owned by City - | RT-4 | 24 NORTH LAWNDALE | Partially Verified | 1/14/1988 - |
| 16-23-422-002-0000 | 1903 S SAWYER AVE | Owned by City - | RT-4 | 24 NORTH LAWNDALE | Partially Verified | |
| 16-23-311-046-0000 | 1858 S HAMLIN AVE | Owned by City - | RT-4 | 24 NORTH LAWNDALE | Partially Verified | |
| 16-14-327-001-0000 | 3861 W GRENSHAW ST | Owned by City - | RT-4 | 24 NORTH LAWNDALE | Partially Verified | 11/8/1973 - |
| 16-23-406-011-0000 | 1627 S SPAULDING AVE | Owned by City - | RT-4 | 24 NORTH LAWNDALE | Partially Verified | |
| 16-24-106-021-0000 | 3146 W 16TH ST | Owned by City - | RM-5 | 24 NORTH LAWNDALE | Partially Verified | |
| 16-23-208-001-0000 | 1315 S CENTRAL PARK AVE | Owned by City - | RT-4 | 24 NORTH LAWNDALE | Verified | 10/15/2004 - |
| 16-13-316-027-0000 | 3101 W ARTHINGTON ST | Owned by City - | RT-4 | 24 EAST GARFIELD PARK | Unverified | |
| 16-23-318-013-0000 | 2101 S HARDING AVE | Owned by City - | RT-4 | 24 NORTH LAWNDALE | Verified | 1/28/2010 - |
| 16-15-410-011-0000 16-22-211-036-0000 | 747 S KEELER AVE 1334 S KEELER AVE | Owned by City - Owned by City - | RS-3 RT-4 | 24 WEST GARFIELD PARK 24 NORTH LAWNDALE | Unverified Unverified | |
| 16-13-308-012-0000 | 3141 W LEXINGTON ST | Owned by City - | RT-4 | 24 EAST GARFIELD PARK | Unverified | |
| 16-22-106-004-0000 | 1318 S KILBOURN AVE | Owned by City - | M3-3 | 24 NORTH LAWNDALE | Verified | 6/3/1999 - |
| 16-22-106-017-0000 | 1318 S KILBOURN AVE | Owned by City - | M3-3 | 24 NORTH LAWNDALE | Verified | 6/3/1999 - |
| 16-22-204-002-0000 | 4153 W ROOSEVELT RD | Owned by City - | C1-2 | 24 NORTH LAWNDALE | Unverified | |
| 16-15-415-002-0000 | 4325 W FIFTH AVE | Owned by City - | PD 1351 | 24 NORTH LAWNDALE | Unverified | |
| 16-14-327-033-0000 | 1144 S INDEPENDENCE BLVD | Owned by City - | RT-4 | 24 NORTH LAWNDALE | Unverified | |
| 16-23-204-029-0000 | 1230 S CHRISTIANA AVE | Owned by City - | RT-4 | 24 NORTH LAWNDALE | Unverified | |
| 16-22-109-029-0000 | 1414 S KENNETH AVE | Owned by City - | RT-4 | 24 NORTH LAWNDALE | Unverified | |
| 16-22-116-004-0000 | 1509 S KILBOURN AVE | Owned by City - | RT-4 | 24 NORTH LAWNDALE | Unverified | |
| 16-22-208-016-0000 | 1341 S KOSTNER AVE | Owned by City - | RT-4 | 24 NORTH LAWNDALE | Unverified | |
| 16-14-410-038-0000 | 3352 W POLK ST | Owned by City - | PD 535 | 24 EAST GARFIELD PARK | Verified | 8/20/2009 - |
| 16-14-403-018-0000 | 3240 W FLOURNOY ST | Owned by City - | RT-4 | 24 EAST GARFIELD PARK 24 AUSTIN | Unverified | |
| 16-15-312-011-0000 16-15-312-030-0000 | 4735 W ARTHINGTON ST 4722 W FIFTH AVE | Owned by City - Owned by City - | M1-2 M1-2 | 24 AUSTIN 24 AUSTIN | Unverified Unverified | |
| 16-14-421-010-0000 | 1012 S KEDZIE AVE | Owned by City - | M1-2 M1-2 | 24 NORTH LAWNDALE | Partially Verified | 9/22/1989 - |
| 16-14-308-032-0000 | 3620 W LEXINGTON ST | Owned by City - | RT-4 | 24 EAST GARFIELD PARK | Verified | 7/27/2017 - |
| 16-15-411-005-0000 | 4113 W FIFTH AVE | Owned by City - | RT-4 | 24 WEST GARFIELD PARK | Unverified | |
| 16-13-316-034-0000 | 3128 W TAYLOR ST | Owned by City - | C1-2 | 24 EAST GARFIELD PARK | Partially Verified | 12/15/1978 - |
| 16-22-208-036-0000 | 4342 W 14TH ST | Owned by City - | RT-4 | 24 NORTH LAWNDALE | Partially Verified | 3/19/1987 - |
| 16-14-422-027-0000 | 1120 S ST LOUIS AVE | Owned by City - | RT-4 | 24 NORTH LAWNDALE | Partially Verified | 10/28/1971 - |
| 16-22-110-007-0000 | 1419 S KENNETH AVE | Owned by City - | RT-4 | 24 NORTH LAWNDALE | Partially Verified | 5/20/1982 - |
| 16-23-215-016-0000 | 1441 S DRAKE AVE | Owned by City - | RT-4 | 24 NORTH LAWNDALE | Partially Verified | - |
| 16-22-201-028-0000 | 1216 S KILDARE AVE | Owned by City - | RT-4 | 24 NORTH LAWNDALE | Partially Verified | 8/20/1976 - |
| 16-15-415-016-0000 | 1129 S KOSTNER AVE | Owned by City - | PD 1352 | 24 NORTH LAWNDALE | Partially Verified | 12/30/1998 - |
| 16-22-117-005-0000 | 1513 S KENNETH AVE | Owned by City - | RT-4 | 24 NORTH LAWNDALE | Unverified | |
| 16-23-106-038-0000 | 1244 S CENTRAL PARK AVE | Owned by City - | RT-4 | 24 NORTH LAWNDALE | Unverified | - 40/4/40=0 |
| 16-14-422-019-0000 16-13-312-039-0000 | 3526 W GRENSHAW ST 3112 W ARTHINGTON ST | Owned by City - Owned by City - | RT-4 RT-4 | 24 NORTH LAWNDALE 24 EAST GARFIELD PARK | Partially Verified Partially Verified | 10/4/1976 - 11/9/1987 - |
| 16-13-312-039-0000 | 1650 S KARLOV AVE | Owned by City - | RS-3 | 24 NORTH LAWNDALE | Unverified | - 11/2/120/ - |
| | · · · · · · · · · · · · · · · · · · · | | | | | |

| 16-15-425-016-0000 | 925 S KILDARE AVE | Owned by City - | M1-2 | 24 WEST GARFIELD PARK | Partially Verified | 1/14/1999 - |
|------------------------------------------|----------------------------------------------------------------|-------------------------------------------------|-----------------|--------------------------------------------|--------------------------------------------|----------------------------|
| 16-23-224-030-0000 | 1524 S TRUMBULL AVE | Owned by City - | RT-4 | 24 NORTH LAWNDALE | Unverified - | |
| 16-13-316-016-0000 | 3131 W ARTHINGTON ST | Owned by City - | RT-4 | 24 EAST GARFIELD PARK | Partially Verified | 1/20/1977 - |
| 16-15-412-026-0000 | 4034 W LEXINGTON ST | Owned by City - | RS-3 | 24 WEST GARFIELD PARK | Unverified - | - |
| 16-23-223-001-0000 | 1501 S DRAKE AVE | Owned by City - Owned by City - | RT-4 M1-1 | 24 NORTH LAWNDALE 24 WEST GARFIELD PARK | Partially Verified - Unverified - | ≘ |
| 16-15-418-042-0000 16-23-215-013-0000 | 4004 W TAYLOR ST 1437 S DRAKE AVE | Owned by City - | RT-4 | 24 NORTH LAWNDALE | Partially Verified - | - |
| 16-23-110-035-0000 | 1356 S INDEPENDENCE BLVD | Owned by City - | RT-4 | 24 NORTH LAWNDALE | Partially Verified | 9/7/1989 - |
| 16-22-215-019-0000 | 1335 S KOMENSKY AVE | Owned by City - | RT-4 | 24 NORTH LAWNDALE | Partially Verified | 1/30/1975 - |
| 16-23-223-003-0000 | 1505 S DRAKE AVE | Owned by City - | RT-4 | 24 NORTH LAWNDALE | Partially Verified - | - |
| 16-15-316-043-0000 16-23-215-018-0000 | 4522 W FIFTH AVE 1445 S DRAKE AVE | Owned by City - Owned by City - | M1-1 RT-4 | 24 WEST GARFIELD PARK 24 NORTH LAWNDALE | Partially Verified Partially Verified - | 8/24/1979 - |
| 16-14-301-009-0000 | 3936 W FLOURNOY ST | Owned by City - | RT-4 | 24 WEST GARFIELD PARK | Partially Verified | 11/13/1974 - |
| 16-14-303-026-0000 | 3724 W FLOURNOY ST | Owned by City - | C1-1 | 24 EAST GARFIELD PARK | Unverified - | ,, |
| 16-14-401-041-0000 | 610 S HOMAN AVE | Owned by City - | M1-3 | 24 EAST GARFIELD PARK | Partially Verified | 1/15/1999 - |
| 16-23-110-033-0000 | 1344 S INDEPENDENCE BLVD | Owned by City - | RT-4 | 24 NORTH LAWNDALE | Partially Verified | 5/23/1978 - |
| 16-22-220-041-0000 | 1456 S KARLOV AVE | Owned by City - | RT-4 | 24 NORTH LAWNDALE | Partially Verified | 7/31/1979 - |
| 16-15-416-023-0000 16-23-117-021-0000 | 4226 W TAYLOR ST 1402 S INDEPENDENCE BLVD | Owned by City - Owned by City - | M1-2 RT-4 | 24 WEST GARFIELD PARK 24 NORTH LAWNDALE | Unverified - Partially Verified | 12/3/1974 - |
| 16-14-313-026-0000 | 3952 W ARTHINGTON ST | Owned by City - | C1-2 | 24 WEST GARFIELD PARK | Partially Verified | 6/12/1984 - |
| 16-22-110-024-0000 | 1406 S KOSTNER AVE | Owned by City - | RT-4 | 24 NORTH LAWNDALE | Partially Verified | 1/4/1972 - |
| 16-15-425-017-0000 | 915 S KILDARE AVE | Owned by City - | M1-2 | 24 WEST GARFIELD PARK | Partially Verified | 1/14/1999 - |
| 16-14-313-027-0000 | 3950 W ARTHINGTON ST | Owned by City - | RT-4 | 24 WEST GARFIELD PARK | Partially Verified | 1/30/1975 - |
| 16-13-316-021-0000 | 3119 W ARTHINGTON ST | Owned by City - | RT-4 | 24 EAST GARFIELD PARK | Partially Verified | 9/17/1986 - |
| 16-13-325-034-0000 16-22-115-038-0000 | 1140 S ALBANY AVE 4512 W 16TH ST | Owned by City - Owned by City - | RT-4 M1-2 | 24 NORTH LAWNDALE 24 NORTH LAWNDALE | Partially Verified Unverified - | 11/17/1969 - |
| 16-22-226-027-0000 | 1512 S KEELER AVE | Owned by City - | RT-4 | 24 NORTH LAWNDALE | Partially Verified | 6/20/1978 - |
| 16-15-418-043-0000 | 4002 W TAYLOR ST | Owned by City - | M1-1 | 24 WEST GARFIELD PARK | Unverified - | - |
| 16-15-409-001-0000 | 4229 W FIFTH AVE | Owned by City - | RT-4 | 24 WEST GARFIELD PARK | Unverified - | - |
| 16-23-108-030-0000 | 1342 S SPRINGFIELD AVE | Owned by City - | RT-4 | 24 NORTH LAWNDALE | Partially Verified | 8/19/1977 - |
| 16-15-415-022-0000 16-23-215-029-0000 | 1101 S KOSTNER AVE 1444 S ST LOUIS AVE | Owned by City - Owned by City - | PD 1352 RT-4 | 24 NORTH LAWNDALE 24 NORTH LAWNDALE | Partially Verified Partially Verified - | 4/13/1995 - |
| 16-23-114-024-0000 | 1414 S HARDING AVE | Owned by City - | RT-4 | 24 NORTH LAWNDALE | Unverified - | - |
| 16-13-325-035-0000 | 1144 S ALBANY AVE | Owned by City - | B3-3 | 24 NORTH LAWNDALE | Partially Verified | 6/17/1969 - |
| 16-22-203-039-0000 | 1250 S KEELER AVE | Owned by City - | RT-4 | 24 NORTH LAWNDALE | Partially Verified | 9/5/1979 - |
| 16-22-406-039-0000 | 4043 W 16TH ST | Owned by City - | B3-2 | 24 NORTH LAWNDALE | Partially Verified | 8/19/1977 - |
| 16-15-427-038-0000 | 4110 W ROOSEVELT RD | Owned by City - | C1-2 | 24 NORTH LAWNDALE | Partially Verified | 8/21/1974 - |
| 16-23-400-065-0000 16-22-406-001-0000 | 1658 S DRAKE AVE | Owned by City - | RT-4 B3-2 | 24 NORTH LAWNDALE 24 NORTH LAWNDALE | Unverified - Unverified - | - |
| 16-22-406-001-0000 | 4055 W 16TH ST 4126 W FIFTH AVE | Owned by City - Owned by City - | RT-4 | 24 WEST GARFIELD PARK | Partially Verified - | - |
| 16-15-407-022-0000 | 619 S KARLOV AVE | Owned by City - | RT-4 | 24 WEST GARFIELD PARK | Partially Verified | 9/2/1986 - |
| 16-23-217-007-0000 | 1427 S TRUMBULL AVE | Owned by City - | RT-4 | 24 NORTH LAWNDALE | Partially Verified - | - |
| 16-22-207-021-0000 | 1259 S KOMENSKY AVE | Owned by City - | RT-4 | 24 NORTH LAWNDALE | Partially Verified | 2/11/1972 - |
| 16-15-417-036-0000 | 4116 W TAYLOR ST | Owned by City - | M1-1 | 24 WEST GARFIELD PARK | Partially Verified | 1/2/1973 - |
| 16-22-230-038-0000 | 4012 W 16TH ST | Owned by City - | B3-2 B3-1 | 24 NORTH LAWNDALE | Partially Verified | 4/25/1972 - |
| 16-22-223-035-0000 16-23-214-027-0000 | 1558 S KOLIN AVE 1442 S DRAKE AVE | Owned by City - Owned by City - | B3-1 RT-4 | 24 NORTH LAWNDALE 24 NORTH LAWNDALE | Partially Verified Partially Verified - | 11/14/1989 - |
| 16-23-105-001-0000 | 3659 W ROOSEVELT RD | Owned by City - | B3-2 | 24 NORTH LAWNDALE | Partially Verified | 9/28/1989 - |
| 16-14-303-025-0000 | 615 S INDEPENDENCE BLVD | Owned by City - | B3-3 | 24 EAST GARFIELD PARK | Unverified - | |
| 16-13-308-040-0000 | 3116 W POLK ST | Owned by City - | RT-4 | 24 EAST GARFIELD PARK | Partially Verified | 11/18/1969 - |
| 16-15-125-024-0000 | 4746 W HARRISON ST | Owned by City - | M1-2 | 24 AUSTIN | Partially Verified | 4/23/1987 - |
| 16-23-104-033-0000 16-14-300-002-0000 | 1252 S LAWNDALE AVE 3955 W FIFTH AVE | Owned by City - Owned by City - | RT-4 C1-2 | 24 NORTH LAWNDALE 24 WEST GARFIELD PARK | Partially Verified Partially Verified | 7/10/1975 - 4/23/2002 - |
| 16-15-425-003-0000 | 1151 S KOSTNER AVE | Owned by City - | PD 1352 | 24 NORTH LAWNDALE | Partially Verified | 5/8/1998 - |
| 16-22-204-030-0000 | 1232 S KEDVALE AVE | Owned by City - | RT-4 | 24 NORTH LAWNDALE | Unverified - | - |
| 16-23-127-016-0000 | 1545 S RIDGEWAY AVE | Owned by City - | RT-4 | 24 NORTH LAWNDALE | Unverified - | - |
| 16-23-202-004-0000 | 1253 S CENTRAL PARK AVE | Owned by City - | RT-4 | 24 NORTH LAWNDALE | Partially Verified - | - |
| 16-23-124-001-0000 16-14-500-074-0000 | 1501 S SPRINGFIELD AVE 3608 W FLOURNOY ST | Owned by City - Owned by City - | RT-4 RT-4 | 24 NORTH LAWNDALE 24 EAST GARFIELD PARK | Partially Verified Unverified - | 7/21/1980 - |
| 16-23-306-012-0000 | 1641 S LAWNDALE AVE | Owned by City - | RT-4 | 24 NORTH LAWNDALE | Partially Verified - | - |
| 16-14-422-009-0000 | 3531 W FILLMORE ST | Owned by City - | M1-2 | 24 NORTH LAWNDALE | Partially Verified | 7/9/2018 - |
| 16-23-105-014-0000 | 1235 S LAWNDALE AVE | Owned by City - | RT-4 | 24 NORTH LAWNDALE | Partially Verified | 2/7/1980 - |
| 16-14-426-029-0000 | 3522 W ROOSEVELT RD | Owned by City - | PD 793 | 24 NORTH LAWNDALE | Partially Verified | 4/21/1969 - |
| 16-22-229-042-0000 | 4557 W 16TH ST | Owned by City - | M2-3 | 24 NORTH LAWNDALE | Partially Verified | 4/10/1972 - |
| 16-23-128-036-0000 16-13-316-024-0000 | 3640 W 16TH ST 3113 W ARTHINGTON ST | Owned by City - | B3-2 RT-4 | 24 NORTH LAWNDALE 24 EAST GARFIELD PARK | Unverified - Partially Verified | 5/22/1978 - |
| 16-15-415-014-0000 | 1125 S KOSTNER AVE | Owned by City - Owned by City - | PD 1352 | 24 NORTH LAWNDALE | Partially Verified | 6/21/1999 - |
| 16-23-300-023-0000 | 1614 S HARDING AVE | Owned by City - | RT-4 | 24 NORTH LAWNDALE | Unverified - | - |
| 16-22-223-030-0000 | 1540 S KOLIN AVE | Owned by City - | RT-4 | 24 NORTH LAWNDALE | Partially Verified | 1/6/1989 - |
| 16-22-223-019-0000 | 1500 S KOLIN AVE | Owned by City - | RT-4 | 24 NORTH LAWNDALE | Unverified - | - |
| 16-15-425-015-0000 | 4340 W ROOSEVELT RD | Owned by City - | PD 1352 | 24 NORTH LAWNDALE | Partially Verified | 5/21/1998 - |
| 16-22-211-040-0000 16-23-402-023-0000 | 1344 S KEELER AVE 1606 S TRUMBULL AVE | Owned by City - Owned by City - | RT-4 RT-4 | 24 NORTH LAWNDALE 24 NORTH LAWNDALE | Partially Verified Partially Verified - | 3/1/1973 - |
| 16-23-121-020-0000 | 1423 S MILLARD AVE | Owned by City - | RT-4 | 24 NORTH LAWNDALE | Partially Verified | 4/8/1972 - |
| 16-15-312-025-0000 | 4704 W FIFTH AVE | Owned by City - | M1-2 | 24 AUSTIN | Unverified - | - |
| 16-15-412-018-0000 | 4009 W FIFTH AVE | Owned by City - | B3-2 | 24 WEST GARFIELD PARK | Unverified - | - |
| 16-22-208-039-0000 | 4334 W 14TH ST | Owned by City - | RT-4 | 24 NORTH LAWNDALE | Partially Verified | 9/19/1972 - |
| 16-14-324-045-0000 | 1122 S INDEPENDENCE BLVD | Owned by City - | RT-4 | 24 NORTH LAWNDALE | Unverified - | - |
| 16-15-425-002-0000 16-23-117-007-0000 | 1147 S KOSTNER AVE 1421 S AVERS AVE | Owned by City - Owned by City - | PD 1352 RT-4 | 24 NORTH LAWNDALE 24 NORTH LAWNDALE | Partially Verified Partially Verified | 5/8/1998 - 9/20/1976 - |
| 16-23-215-028-0000 | 1442 S ST LOUIS AVE | Owned by City - | RT-4 | 24 NORTH LAWNDALE | Partially Verified - | 5/20/15/0 |
| 16-22-227-018-0000 | 1504 S KEDVALE AVE | Owned by City - | RT-4 | 24 NORTH LAWNDALE | Partially Verified | 12/10/1979 - |
| 16-23-201-018-0000 | 1231 S ST LOUIS AVE | Owned by City - | RT-4 | 24 NORTH LAWNDALE | Partially Verified - | = |
| 16-14-422-018-0000 | 3530 W GRENSHAW ST | Owned by City - | RT-4 | 24 NORTH LAWNDALE | Partially Verified | 5/1/1984 - |
| 16-23-126-013-0000 | 1547 S HAMLIN AVE | Owned by City - | RT-4 | 24 NORTH LAWNDALE | Partially Verified | 12/16/1974 - |
| 16-23-115-014-0000 16-23-402-024-0000 | 1427 S HARDING AVE 1608 S TRUMBULL AVE | Owned by City - Owned by City - | RT-4 RT-4 | 24 NORTH LAWNDALE 24 NORTH LAWNDALE | Partially Verified Unverified - | 4/14/1972 - |
| 16-15-416-024-0000 | 4224 W TAYLOR ST | Owned by City - | M1-2 | 24 WEST GARFIELD PARK | Unverified - | - |
| 16-22-207-020-0000 | 1255 S KOMENSKY AVE | Owned by City - | RT-4 | 24 NORTH LAWNDALE | Partially Verified | 5/21/1970 - |
| 16-23-129-004-0000 | 1511 S MILLARD AVE | Owned by City - | RT-4 | 24 NORTH LAWNDALE | Partially Verified - | - |
| 16-23-114-034-0000 | 1438 S HARDING AVE | Owned by City - | RT-4 | 24 NORTH LAWNDALE | Unverified - | - |
| 16-23-300-025-0000 16-15-410-010-0000 | 1616 S HARDING AVE 743 S KEELER AVE | Owned by City - Owned by City - | RT-4 RS-3 | 24 NORTH LAWNDALE 24 WEST GARFIELD PARK | Partially Verified - Partially Verified | - 2/21/1985 - |
| 16-15-312-027-0000 | 4736 W FIFTH AVE | Owned by City - | M1-2 | 24 AUSTIN | Unverified - | |
| 16-15-413-027-0000 | 736 S PULASKI RD | Owned by City - | B3-2 | 24 WEST GARFIELD PARK | Unverified - | - |
| 16-13-316-020-0000 | | Owned by City - | RT-4 | 24 EAST GARFIELD PARK | Partially Verified | 2/28/1978 - |
| | 3123 W ARTHINGTON ST | | | | | |
| 16-23-117-035-0000 | 1446 S HAMLIN AVE | Owned by City - | RT-4 | 24 NORTH LAWNDALE | Partially Verified | 7/23/1985 - |
| 16-23-121-018-0000 | 1446 S HAMLIN AVE 1447 S MILLARD AVE | Owned by City - Owned by City - | RT-4 | 24 NORTH LAWNDALE | Partially Verified | 7/23/1985 - 7/24/1981 - |
| 16-23-121-018-0000 16-23-217-009-0000 | 1446 S HAMLIN AVE 1447 S MILLARD AVE 1433 S TRUMBULL AVE | Owned by City - Owned by City - Owned by City - | RT-4 RT-4 | 24 NORTH LAWNDALE 24 NORTH LAWNDALE | Partially Verified Partially Verified - | 7/24/1981 - |
| 16-23-121-018-0000 | 1446 S HAMLIN AVE 1447 S MILLARD AVE | Owned by City - Owned by City - | RT-4 | 24 NORTH LAWNDALE | Partially Verified | |

| 16-22-203-029-0000 16-23-208-003-0000 16-13-312-041-0000 | | | | | | |
|-----------------------------------------------------------------------------------------------------------------------------------------------------------------------------------------------------------------------------------------------------------------------------------------------------------------------------------------------------------------------------------------------------------------------------------------------------------------------------------------------------------------------------------------------------------------------------------------------------------------------------------------------------------------------------------------------------------------------------------------------------------------------------------------------------------------------------------------------------------------------------------------------------------------------------------------------------------------------------------------------------------------------------------------------------------------------------------------------------------------------------------------------------------------------------------------------------------------------------------------------------------------|-------------------------------------------------------------------------------------------------------------------------------------------------------------------------------------------------------------------------------------------------------------------------------------------------------------------------------------------------------------------------------------------------------------------------------------------------------------------------------------------------------------------------------------------------------------------------------------------------------------------------------------------------------------------------------------------------------------------------------------------------------------------------------------------------------------------------------------------------------------------------------------|-----------------------------------------------------------------------------------------------------------------------------------------------------------------------------------------------------------------------------------------------------------------------------------------------------------------------------------------------------------------------------------------------------------------------------------------------------------------------------------------------------------------------------------------------------------------------------------------------------------------------------------------------------------------------------------------------------------------------------------------------------------------------------------------------------------------------------------------------------------------------------------------------------------------------------------------------------------------------------------------------------------------------------------|----------------------------------------------------------------------------------------------------------------------|--------------------------------------------------------------------------------------------------------------------------------------------------------------------------------------------------------------------------------------------------------------------------------------------------------------------------------------------------------------------------------------------------------------------------------------------------------------------------------------------------------------------------------------------------------------------------------------------------------------------------------------------------------------------------------------------------------------------------------------------------------------------------------------------------------------------------------------------------------------------------------------------------------------------------------------------------------------------------------------------------------------------------------------------------------------------------------------------------------------------------------------------------------------------------------------------------------------------------------------------------------------------------------------------------------------------------------------------------------------------------------------------------------------------------------------------------------------------------------------------------------------------------------------------------------------------------------------------------------------------------------------------------------------------------------------------------------------------------------------------------------------------------------------------------------------------------------------------------------------------------------------------------------------------------------------------------------------------------------------------------------------------------------------------------------------------------------------------------------------------------------|--------------------------------------------------------------------------------------------------------------------------------------------------------------------------------------------------------------------------------------------------------------------------------------------------------------------------------------------------------------------------------------------------------------------------------------------------------------------------------------------------------------------------------------------------------------------------------------------------------------------------------------------------------------------------------------------------------------------------------------------------------------------------------------------------------------------------------------------------------------------------------------------------------------------------------------------------------------------------------------------------------------------------------------------------------------------------------------------------------------------------------------------------------------------------------------------------------------------------------------------------------------------------------------------------------------------------------------------------------------------------------------------------------------------------------------------------------------------|----------------------------------------------------------------------------------------------------------------------------------------------------------------|
| | 1220 S KEELER AVE | Owned by City - | RT-4 RT-4 | 24 NORTH LAWNDALE | Partially Verified | 5/11/1982 - |
| 10 13 312 041 0000 | 1323 S CENTRAL PARK AVE 3108 W ARTHINGTON ST | Owned by City - Owned by City - | RT-4 | 24 NORTH LAWNDALE 24 EAST GARFIELD PARK | Unverified - Partially Verified | 10/1/1973 - |
| 16-15-312-031-0000 | 4718 W FIFTH AVE | Owned by City - | M1-2 | 24 AUSTIN | Unverified - | 10/1/19/3 |
| 16-22-110-025-0000 | 1408 S KOSTNER AVE | Owned by City - | RT-4 | 24 NORTH LAWNDALE | Partially Verified | 2/9/1976 - |
| 16-15-121-003-0000 | 411 S CICERO AVE | Owned by City - | B3-2 | 24 AUSTIN | Partially Verified | 6/12/1980 - |
| 16-23-123-018-0000 | 1500 S SPRINGFIELD AVE | Owned by City - | RT-4 | 24 NORTH LAWNDALE | Partially Verified | 1/14/1986 - |
| 16-22-405-012-0000 | 1617 S KEDVALE AVE | Owned by City - | RS-3 | 24 NORTH LAWNDALE | Unverified - | = |
| 16-23-225-021-0000 | 1500 S HOMAN AVE | Owned by City - | RT-4 | 24 NORTH LAWNDALE | Partially Verified - | - |
| 16-23-403-010-0000 | 1631 S TRUMBULL AVE | Owned by City - | RT-4 | 24 NORTH LAWNDALE | Unverified - | - |
| 16-23-208-022-0000 | 3534 W DOUGLAS BLVD | Owned by City - | RT-4 | 24 NORTH LAWNDALE | Partially Verified - | - |
| 16-23-214-016-0000 | 3559 W DOUGLAS BLVD | Owned by City - | RT-4 | 24 NORTH LAWNDALE | Unverified - | - |
| 16-23-303-045-0000 | 1658 S HAMLIN AVE | Owned by City - | RT-4 | 24 NORTH LAWNDALE | Partially Verified - | |
| 16-22-109-007-0000 | 1417 S KILBOURN AVE | Owned by City - | RT-4 | 24 NORTH LAWNDALE | Partially Verified | 3/1/1973 - |
| 16-23-224-040-0000 | 1554 S TRUMBULL AVE | Owned by City - | B3-2 | 24 NORTH LAWNDALE | Partially Verified - | - |
| 16-22-411-015-0000 | 4132 W 19TH ST | Owned by City - | PD 10 | 24 NORTH LAWNDALE | Unverified - | 40/22/4074 |
| 16-22-219-033-0000 | 1442 S KEDVALE AVE | Owned by City - | RT-4 | 24 NORTH LAWNDALE | Partially Verified | 10/22/1974 - 5/22/1978 - |
| 16-22-214-041-0000 | 1346 S KOMENSKY AVE | Owned by City - | RT-4 RT-4 | 24 NORTH LAWNDALE 24 NORTH LAWNDALE | Partially Verified | 5/22/1978 - |
| 16-23-129-021-0000 16-23-208-021-0000 | 1500 S CENTRAL PARK AVE 3536 W DOUGLAS BLVD | Owned by City - Owned by City - | RT-4 | 24 NORTH LAWNDALE 24 NORTH LAWNDALE | Partially Verified - Partially Verified - | - |
| 16-14-408-023-0000 | 3554 W POLK ST | Owned by City - | RT-4 | 24 EAST GARFIELD PARK | Partially Verified | 4/27/1976 - |
| 16-23-124-018-0000 | 1524 S AVERS AVE | Owned by City - | RT-4 | 24 NORTH LAWNDALE | Partially Verified | 2/26/1973 - |
| 16-23-403-028-0000 | 1618 S HOMAN AVE | Owned by City - | RT-4 | 24 NORTH LAWNDALE | Partially Verified - | -,, |
| 16-23-114-033-0000 | 1436 S HARDING AVE | Owned by City - | RT-4 | 24 NORTH LAWNDALE | Unverified - | - |
| 16-22-215-009-0000 | 1327 S KOMENSKY AVE | Owned by City - | RT-4 | 24 NORTH LAWNDALE | Partially Verified | 5/31/1972 - |
| 16-22-228-036-0000 | 4126 W 16TH ST | Owned by City - | B3-2 | 24 NORTH LAWNDALE | Partially Verified | 6/27/1989 - |
| 16-23-128-001-0000 | 1505 S LAWNDALE AVE | Owned by City - | RT-4 | 24 NORTH LAWNDALE | Partially Verified - | - |
| 16-23-106-035-0000 | 1236 S CENTRAL PARK AVE | Owned by City - | RT-4 | 24 NORTH LAWNDALE | Partially Verified | 8/6/1974 - |
| 16-23-115-039-0000 | 1448 S SPRINGFIELD AVE | Owned by City - | RT-4 | 24 NORTH LAWNDALE | Partially Verified | 6/30/1972 - |
| 16-22-404-039-0000 | 1636 S KEDVALE AVE | Owned by City - | RS-3 | 24 NORTH LAWNDALE | Unverified - | - |
| 16-22-205-007-0000 | 4103 W ROOSEVELT RD | Owned by City - | C1-2 | 24 NORTH LAWNDALE | Unverified - | - |
| 16-23-209-030-0000 | 3412 W DOUGLAS BLVD | Owned by City - | RT-4 | 24 NORTH LAWNDALE | Partially Verified - | |
| 16-15-417-048-0000 | 4101 W ARTHINGTON ST | Owned by City - | RS-3 | 24 WEST GARFIELD PARK | Partially Verified | 3/10/1982 - |
| 16-15-312-034-0000 | 4708 W FIFTH AVE | Owned by City - | M1-2 | 24 AUSTIN | Unverified - | |
| 16-22-201-044-0000 | 1256 S KILDARE AVE | Owned by City - | RT-4 | 24 NORTH LAWNDALE | Partially Verified | 3/9/1982 - |
| 16-14-319-006-0000 | 3938 W FILLMORE ST | Owned by City - | RT-4 RT-4 | 24 NORTH LAWNDALE 24 NORTH LAWNDALE | Partially Verified | 5/29/1981 - |
| 16-23-202-013-0000 16-23-128-017-0000 | 3521 W 12TH PL | Owned by City - | RT-4 | 24 NORTH LAWNDALE 24 NORTH LAWNDALE | Partially Verified - Partially Verified - | - |
| 16-23-128-017-0000 | 1504 S MILLARD AVE 1523 S KILBOURN AVE | Owned by City - Owned by City - | RT-4 | 24 NORTH LAWNDALE | Partially Verified - | 10/18/1979 - |
| 16-22-413-025-0000 | 1804 S PULASKI RD | Owned by City - | C1-2 | 24 NORTH LAWNDALE | Unverified - | 10/10/19/9 - |
| 16-22-200-022-0000 | 1247 S KOSTNER AVE | Owned by City - | RT-4 | 24 NORTH LAWNDALE | Partially Verified | 4/3/1984 - |
| 16-14-309-025-0000 | 3942 W POLK ST | Owned by City - | RT-4 | 24 WEST GARFIELD PARK | Unverified - | 4/3/1304 |
| 16-23-217-010-0000 | 1435 S TRUMBULL AVE | Owned by City - | RT-4 | 24 NORTH LAWNDALE | Partially Verified - | _ |
| 16-23-126-030-0000 | 1544 S RIDGEWAY AVE | Owned by City - | RT-4 | 24 NORTH LAWNDALE | Partially Verified | 4/2/1970 - |
| 16-23-305-002-0000 | 1605 S RIDGEWAY AVE | Owned by City - | B3-2 | 24 NORTH LAWNDALE | Unverified - | - |
| 16-23-222-016-0000 | 1547 S CENTRAL PARK AVE | Owned by City - | RT-4 | 24 NORTH LAWNDALE | Unverified - | - |
| 16-22-406-006-0000 | 4045 W 16TH ST | Owned by City - | B3-2 | 24 NORTH LAWNDALE | Partially Verified | 1/20/1977 - |
| 16-23-103-001-0000 | 3825 W ROOSEVELT RD | Owned by City - | B3-2 | 24 NORTH LAWNDALE | Partially Verified | 10/20/1972 - |
| 16-22-208-037-0000 | 4338 W 14TH ST | Owned by City - | RT-4 | 24 NORTH LAWNDALE | Partially Verified | 9/7/1989 - |
| 16-23-104-024-0000 | 1228 S LAWNDALE AVE | Owned by City - | RT-4 | 24 NORTH LAWNDALE | Unverified - | = |
| 16-14-303-020-0000 | 613 S INDEPENDENCE BLVD | Owned by City - | B3-3 | 24 EAST GARFIELD PARK | Unverified - | - |
| 16-13-316-023-0000 | 3115 W ARTHINGTON ST | Owned by City - | RT-4 | 24 EAST GARFIELD PARK | Partially Verified | 4/9/1975 - |
| 16-13-325-039-0000 | 3116 W ROOSEVELT RD | Owned by City - | B3-3 | 24 NORTH LAWNDALE | Partially Verified | 2/4/1980 - |
| 16-22-116-035-0000 | 1542 S KENNETH AVE | Owned by City - | RT-4 | 24 NORTH LAWNDALE | Unverified - | |
| 16-23-110-036-0000 | 1336 S INDEPENDENCE BLVD | Owned by City - | RT-4 | 24 NORTH LAWNDALE | Partially Verified | 9/1/1971 - |
| 16-13-312-033-0000 | 3128 W ARTHINGTON ST | Owned by City - | RT-4 | 24 EAST GARFIELD PARK | Partially Verified | 3/1/1973 - |
| 16-23-209-019-0000 | 1324 S HOMAN AVE | Owned by City - | RT-4 RT-4 | 24 NORTH LAWNDALE 24 NORTH LAWNDALE | Partially Verified - | 12/28/1979 - |
| 16-23-112-004-0000 16-15-404-031-0000 | 1309 S LAWNDALE AVE 704 S KEELER AVE | Owned by City - Owned by City - | RT-4 | 24 WEST GARFIELD PARK | Partially Verified Partially Verified | 3/1/1973 - |
| | | | RT-4 | 24 NORTH LAWNDALE | Unverified - | 3/1/15/3 - |
| | 1400 S KOMENSKY AVE | | 1111-4 | 24 NORTH LAWNDALL | | _ |
| 16-22-221-024-0000 16-23-216-014-0000 | 1400 S KOMENSKY AVE | Owned by City - | RT-4 | 24 NORTH LAWNDALE | Partially Verified - | - |
| 16-23-216-014-0000 | 1445 S ST LOUIS AVE | Owned by City - | RT-4 RT-4 | 24 NORTH LAWNDALE 24 WEST GARFIELD PARK | Partially Verified - Univerified - | - - |
| 16-23-216-014-0000 16-15-412-029-0000 | 1445 S ST LOUIS AVE 4031 W FIFTH AVE | Owned by City - Owned by City - | RT-4 RT-4 RM-5 | 24 WEST GARFIELD PARK | Unverified - | - - - |
| 16-23-216-014-0000 | 1445 S ST LOUIS AVE | Owned by City - Owned by City - Owned by City - | RT-4 | | Unverified - Unverified - | - - - - 9/13/1977 - |
| 16-23-216-014-0000 16-15-412-029-0000 16-14-318-028-0000 | 1445 S ST LOUIS AVE 4031 W FIFTH AVE 914 S INDEPENDENCE BLVD | Owned by City - Owned by City - | RT-4 RM-5 | 24 WEST GARFIELD PARK 24 WEST GARFIELD PARK | Unverified - | - - - - 9/13/1977 - |
| 16-23-216-014-0000 16-15-412-029-0000 16-14-318-028-0000 16-22-226-033-0000 | 1445 S ST LOUIS AVE 4031 W FIFTH AVE 914 S INDEPENDENCE BLVD 1532 S KEELER AVE | Owned by City - Owned by City - Owned by City - Owned by City - | RT-4 RM-5 RT-4 | 24 WEST GARFIELD PARK 24 WEST GARFIELD PARK 24 NORTH LAWNDALE | Unverified - Unverified - Partially Verified | - - - 9/13/1977 - - |
| 16-23-216-014-0000 16-15-412-029-0000 16-14-318-028-0000 16-22-226-033-0000 16-14-328-040-0000 | 1445 S ST LOUIS AVE 4031 W FIFTH AVE 914 S INDEPENDENCE BLVD 1532 S KEELER AVE 3714 W ROOSEVELT RD | Owned by City - | RT-4 RM-5 RT-4 C1-2 | 24 WEST GARFIELD PARK 24 WEST GARFIELD PARK 24 NORTH LAWNDALE 24 NORTH LAWNDALE | Unverified - Unverified - Partially Verified Unverified - | 9/13/1977 - - - 10/4/1984 - |
| 16-23-216-014-0000 16-15-412-029-0000 16-14-318-028-0000 16-22-226-033-0000 16-14-328-040-0000 16-23-217-011-0000 | 1445 S ST LOUIS AVE 4031 W FIFTH AVE 914 S INDEPENDENCE BLVD 1532 S KEELER AVE 3714 W ROOSEVELT RD 1437 S TRUMBULL AVE | Owned by City - | RT-4 RM-5 RT-4 C1-2 RT-4 | 24 WEST GARFIELD PARK 24 WEST GARFIELD PARK 24 NORTH LAWNDALE 24 NORTH LAWNDALE 24 NORTH LAWNDALE | Unverified - Unverified - Partially Verified Unverified - Partially Verified - | - |
| 16-23-216-014-0000 16-15-412-029-0000 16-13-418-028-0000 16-22-226-033-0000 16-14-328-040-0000 16-23-217-011-0000 16-23-102-001-0000 | 1445 S ST LOUIS AVE 4031 W FIFTH AVE 914 5 INDEPENDENCE BLVD 1532 S KEELER AVE 3714 W ROOSEVELT RD 1437 S TRUMBULL AVE 3859 W ROOSEVELT RD | Owned by City - | RT-4 RM-5 RT-4 C1-2 RT-4 B3-2 | 24 WEST GARFIELD PARK 24 WEST GARFIELD PARK 24 NORTH LAWNDALE 24 NORTH LAWNDALE 24 NORTH LAWNDALE 24 NORTH LAWNDALE | Unverified - Unverified - Partially Verified Unverified - Partially Verified - Partially Verified | - - 10/4/1984 - 8/22/1977 - |
| 16-23-216-014-0000 16-15-412-029-0000 16-13-418-028-0000 16-22-226-033-0000 16-14-328-040-0000 16-23-217-011-0000 16-23-102-001-0000 16-22-213-017-0000 16-22-213-017-0000 16-22-200-023-0000 | 1445 S ST LOUIS AVE 4031 W FIFTH AVE 914 S INDEPENDENCE BLVD 1532 S KEELER AVE 3714 W ROOSEVELT RD 1437 S TRUMBULL AVE 3859 W ROOSEVELT RD 1340 S KARLOV AVE 4025 W 16TH ST 1249 S KOSTNER AVE | Owned by City - | RT-4 RM-5 RT-4 C1-2 RT-4 B3-2 RT-4 B3-2 RT-4 | 24 WEST GARFIELD PARK 24 WEST GARFIELD PARK 24 NORTH LAWNDALE | Unverified - Unverified - Partially Verified Unverified - Partially Verified - Partially Verified Partially Verified Unverified - Partially Verified | - 10/4/1984 - 8/22/1977 - - 4/3/1984 - |
| 16-23-216-014-0000 16-15-412-029-0000 16-13-4318-028-0000 16-22-226-033-0000 16-14-328-040-0000 16-23-217-011-0000 16-23-102-001-0000 16-22-2407-001-0000 16-22-2000-023-0000 16-14-403-020-0000 | 1445 S ST LOUIS AVE 4031 W FIFTH AVE 914 S INDEPENDENCE BLVD 1532 S KEELER AVE 3714 W ROOSEVELT RD 1437 S TRUMBULL AVE 3859 W ROOSEVELT RD 1340 S KARLOV AVE 4025 W 16TH ST 1249 S KOSTNER AVE 3232 W FLOURNOY ST | Owned by City | RT-4 RM-5 RT-4 C1-2 RT-4 B3-2 RT-4 B3-2 RT-4 RT-4 | 24 WEST GARFIELD PARK 24 WEST GARFIELD PARK 24 NORTH LAWNDALE 24 FAST GARFIELD PARK | Unverified - Unverified - Partially Verified - Partially Verified - Partially Verified - Partially Verified Unverified - Partially Verified Unverified - Partially Verified Partially Verified | - - 10/4/1984 - 8/22/1977 - |
| 16-23-216-014-0000 16-15-412-029-0000 16-14-318-028-0000 16-22-226-033-0000 16-24-328-040-0000 16-23-217-011-0000 16-22-213-017-0000 16-22-213-017-0000 16-22-200-023-0000 16-14-403-020-0000 16-14-326-034-0000 | 1445 S ST LOUIS AVE 4031 W FIFTH AVE 914 SINDEPENDENCE BLVD 1532 S KEELER AVE 3714 W ROOSEVELT RD 1437 S TRUMBULL AVE 3859 W ROOSEVELT RD 1340 S KARLOV AVE 4025 W 16TH ST 1249 S KOSTNER AVE 3232 W FLOURNOY ST 3924 W ROOSEVELT RD | Owned by City - | RT-4 RM-5 RT-4 C1-2 RT-4 B3-2 RT-4 B3-2 RT-4 RT-4 C1-2 | 24 WEST GARFIELD PARK 24 WEST GARFIELD PARK 24 NORTH LAWNDALE 24 EAST GARFIELD PARK 26 NORTH LAWNDALE | Unverified - Unverified - Partially Verified - Unverified - Unverified - | - 10/4/1984 - 8/22/1977 - - 4/3/1984 - |
| 16-23-216-014-0000 16-15-412-029-0000 16-14-318-028-0000 16-22-226-033-0000 16-14-328-040-0000 16-23-107-011-0000 16-23-107-001-0000 16-22-213-017-0000 16-22-200-023-0000 16-14-403-020-00000 16-14-326-034-00000 16-14-326-037-00000 | 1445 S ST LOUIS AVE 4031 W FIFTH AVE 914 SINDEPENDENCE BLVD 1532 S KEELER AVE 3714 W ROOSEVELT RD 1437 S TRUMBULL AVE 3859 W ROOSEVELT RD 1340 S KARLOV AVE 4025 W 16TH ST 1249 S KOSTNER AVE 3232 W FLOURNOY ST 3924 W ROOSEVELT RD 3842 W LEXINGTON ST | Owned by City - | RT-4 RM-5 RT-4 C1-2 RT-4 B3-2 RT-4 B3-2 RT-4 C1-2 RT-4 | 24 WEST GARFIELD PARK 24 WEST GARFIELD PARK 24 NORTH LAWNDALE 24 EAST GARFIELD PARK 24 NORTH LAWNDALE 24 WEST GARFIELD PARK 26 WEST GARFIELD PARK | Unverified - Unverified - Partially Verified Unverified - Partially Verified - Partially Verified Partially Verified Unverified - Partially Verified Unverified - Unverified - Unverified - Unverified - Unverified - | - 10/4/1984 - 8/22/1977 - - 4/3/1984 - |
| 16-23-216-014-0000 16-15-412-029-0000 16-14-318-028-0000 16-22-226-033-0000 16-14-328-040-0000 16-23-217-011-0000 16-22-213-017-0000 16-22-407-001-0000 16-22-000-023-0000 16-14-403-020-0000 16-14-326-034-0000 16-14-326-037-0000 16-23-214-032-0000 | 1445 S ST LOUIS AVE 4031 W FIFTH AVE 914 5 INDEPENDENCE BLVD 1532 S KEELER AVE 3714 W ROOSEVELT RD 1437 S TRUMBULL AVE 3859 W ROOSEVELT RD 1340 S KARLOV AVE 4025 W 16TH ST 1249 S KOSTNER AVE 3232 W FLOURNOY ST 3924 W ROOSEVELT RD 3842 W LEXINGTON ST 3555 W DOUGLAS BLVD | Owned by City | RT-4 RM-5 RT-4 C1-2 RT-4 B3-2 RT-4 B3-2 RT-4 RT-4 C1-2 RT-4 | 24 WEST GARFIELD PARK 24 WEST GARFIELD PARK 24 NORTH LAWNDALE 24 EAST GARFIELD PARK 24 NORTH LAWNDALE 24 WEST GARFIELD PARK 24 NORTH LAWNDALE | Unverified - Unverified - Partially Verified - Partially Verified - Partially Verified - Partially Verified Unverified - Partially Verified Unverified - Partially Verified Unverified - Unverified - Unverified - Unverified - Unverified - | 10/4/1984 - 8/22/1977 - 4/3/1984 - 11/9/1973 - |
| 16-23-216-014-0000 16-15-412-029-0000 16-14-318-028-0000 16-22-226-033-0000 16-24-328-040-0000 16-23-102-001-0000 16-22-217-011-0000 16-22-213-017-0000 16-22-200-023-0000 16-14-403-020-0000 16-14-366-034-0000 16-14-366-027-0000 16-23-214-032-00000 16-23-214-032-00000 16-23-214-032-00000 16-23-214-032-00000 16-23-214-032-0000000000000000000000000000000000 | 1445 S ST LOUIS AVE 4031 W FIFTH AVE 914 SINDEPENDENCE BLVD 1532 S KEELER AVE 3714 W ROOSEVELT RD 1437 S TRUMBULL AVE 3859 W ROOSEVELT RD 1340 S KARLOV AVE 4025 W 16TH ST 1249 S KOSTNER AVE 3232 W FLOURNOY ST 3924 W REXINGTON ST 3555 W DOUGLAS BLVD 1516 S KENNETH AVE | Owned by City - | RT-4 RM-5 RT-4 C1-2 RT-4 B3-2 RT-4 B3-2 RT-4 C1-2 RT-4 RT-4 | 24 WEST GARFIELD PARK 24 WEST GARFIELD PARK 24 NORTH LAWNDALE 24 WEST GARFIELD PARK 24 NORTH LAWNDALE 24 NORTH LAWNDALE 24 NORTH LAWNDALE 24 NORTH LAWNDALE 26 NORTH LAWNDALE 27 NORTH LAWNDALE 28 NORTH LAWNDALE | Unverified - Unverified - Partially Verified - Partially Verified - Partially Verified - Partially Verified - Unverified - Partially Verified - Partially Verified - Unverified - Unverified - Unverified - Unverified - Unverified - Partially Verified - Partially Verified - Partially Verified - Partially Verified - | - 10/4/1984 - 8/22/1977 - - 4/3/1984 - |
| 16-23-216-014-0000 16-15-412-029-0000 16-14-318-028-0000 16-22-226-033-0000 16-14-328-040-0000 16-23-107-011-0000 16-23-107-001-0000 16-22-213-017-0000 16-22-200-023-0000 16-14-403-020-0000 16-14-306-034-0000 16-14-306-027-0000 16-23-214-032-0000 16-23-214-032-0000 16-23-214-032-0000 16-23-214-032-0000 16-23-214-032-0000 16-23-400-064-0000 | 1445 S ST LOUIS AVE 4031 W FIFTH AVE 914 SINDEPENDENCE BLVD 1532 S KEELER AVE 3714 W ROOSEVELT RD 1437 S TRUMBULL AVE 3859 W ROOSEVELT RD 1340 S KARLOV AVE 4025 W 16TH ST 1249 S KOSTNER AVE 3232 W FLOURNOY ST 9324 W ROOSEVELT RD 3842 W LEXINGTON ST 3555 W DOUGLAS BLVD 1516 S KENNETH AVE 1654 S DRAKE AVE | Owned by City - | RT-4 RM-5 RT-4 C1-2 RT-4 B3-2 RT-4 B3-2 RT-4 C1-2 RT-4 RT-4 RT-4 | 24 WEST GARFIELD PARK 24 WEST GARFIELD PARK 24 NORTH LAWNDALE 24 EAST GARFIELD PARK 24 NORTH LAWNDALE 24 WEST GARFIELD PARK 24 NORTH LAWNDALE | Unverified - Unverified - Partially Verified - Unverified - Unverified - Partially Verified - Unverified - | 10/4/1984 - 8/22/1977 - 4/3/1984 - 11/9/1973 - |
| 16-23-216-014-0000 16-15-412-029-0000 16-14-318-028-0000 16-22-226-033-0000 16-14-328-040-0000 16-23-217-011-0000 16-22-213-017-0000 16-22-407-001-0000 16-22-00002 16-14-403-020-0000 16-14-326-034-0000 16-14-326-034-0000 16-22-210-0000 16-22-210-0000 16-22-210-0000 16-22-210-0000 16-22-210-0000 16-22-210-0000 16-22-210-0000 16-22-210-0000 16-22-210-0000 16-23-210-0000 16-23-210-0000 | 1445 S ST LOUIS AVE 4031 W FIFTH AVE 914 SINDEPENDENCE BLVD 1532 S KEELER AVE 3714 W ROOSEVELT RD 1437 S TRUMBULL AVE 3859 W ROOSEVELT RD 1340 S KARLOV AVE 4025 W 16TH ST 1249 S KOSTNER AVE 3232 W FLOURNOY ST 3924 W ROOSEVELT RD 3842 W LEXINGTON ST 3555 W DOUGLAS BLVD 1516 S KENNETH AVE 1654 S DRAKE AVE 4312 W 14TH ST | Owned by City | RT-4 RM-5 RT-4 C1-2 RT-4 B3-2 RT-4 RT-4 C1-2 RT-4 RT-4 RT-4 RT-4 RT-4 | 24 WEST GARFIELD PARK 24 WEST GARFIELD PARK 24 NORTH LAWNDALE 24 EAST GARFIELD PARK 24 NORTH LAWNDALE 24 WEST GARFIELD PARK 24 NORTH LAWNDALE | Unverified - Unverified - Partially Verified - Partially Verified - Partially Verified - Partially Verified - Unverified - Partially Verified - Unverified - Unverified - Unverified - Unverified - Unverified - Partially Verified Unverified - Partially Verified Partially Verified Partially Verified Partially Verified | 10/4/1984 - 8/22/1977 - 4/3/1984 - 11/9/1973 - 9/19/1980 - 10/4/1976 - |
| 16-23-216-014-0000 16-15-412-029-0000 16-14-318-028-0000 16-22-226-033-0000 16-24-328-040-0000 16-23-102-001-0000 16-22-17-011-0000 16-22-107-00000 16-22-200-023-0000 16-14-403-020-0000 16-14-306-027-0000 16-13-308-027-0000 16-23-314-032-0000 16-23-314-032-0000 16-23-314-032-0000 16-23-314-032-0000 16-23-300-064-0000 16-23-300-064-0000 16-23-300-064-0000 16-23-300-0000 16-13-308-027-0000 | 1445 S ST LOUIS AVE 4031 W FIFTH AVE 914 SINDEPENDENCE BLVD 1532 S KEELER AVE 3714 W ROOSEVELT RD 1437 S TRUMBULL AVE 3859 W ROOSEVELT RD 1340 S KARLOV AVE 4025 W 16TH ST 1249 S KOSTNER AVE 3232 W FLOURNOY ST 3924 W ROOSEVELT RD 3842 W LEXINGTON ST 3555 W DOUGLAS BLVD 1516 S KENNETH AVE 1654 S DRAKE AVE 4312 W 14TH ST 43107 W LEXINGTON ST | Owned by City - | RT-4 RM-5 RT-4 C1-2 RT-4 B3-2 RT-4 B3-2 RT-4 C1-2 RT-4 RT-4 RT-4 RT-4 | 24 WEST GARFIELD PARK 24 WEST GARFIELD PARK 24 NORTH LAWNDALE 24 RORTH LAWNDALE 24 EAST GARFIELD PARK | Unverified - Unverified - Partially Verified - Unverified - Unverified - Unverified - Unverified - Partially Verified - | 10/4/1984 - 8/22/1977 - 4/3/1984 - 11/9/1973 - 9/19/1980 - 10/4/1976 - 1/28/1976 - |
| 16-23-216-014-0000 16-15-412-029-0000 16-14-318-028-0000 16-22-226-033-0000 16-14-328-040-0000 16-23-107-011-0000 16-23-107-001-0000 16-22-213-017-0000 16-22-200-023-0000 16-14-403-020-0000 16-14-306-027-0000 16-23-214-032-0000 16-22-209-032-0000 16-22-209-032-0000 16-23-308-027-0000 16-23-308-027-0000 16-23-308-027-0000 16-23-308-027-0000 16-23-308-027-0000 16-23-308-027-0000 16-23-308-027-0000 16-23-308-027-0000 16-23-308-027-0000 | 1445 S ST LOUIS AVE 4031 W FIFTH AVE 914 SINDEPENDENCE BLVD 1532 S KEELER AVE 3714 W ROOSEVELT RD 1437 S TRUMBULL AVE 3859 W ROOSEVELT RD 1340 S KARLOV AVE 4025 W 16TH ST 1249 S KOSTNER AVE 3232 W FLOURNOY ST 3924 W ROOSEVELT RD 3842 W LEXINGTON ST 3555 W DOUGLAS BLVD 1516 S KENNETH AVE 1654 S DRAKE AVE 4312 W 14TH ST 3107 W LEXINGTON ST 1816 S FULLASKI RD | Owned by City | RT-4 RM-5 RT-4 C1-2 RT-4 B3-2 RT-4 B3-2 RT-4 RT-4 RT-4 RT-4 RT-4 RT-4 RT-4 RT-4 | 24 WEST GARFIELD PARK 24 WEST GARFIELD PARK 24 NORTH LAWNDALE 24 EAST GARFIELD PARK 24 NORTH LAWNDALE 24 WEST GARFIELD PARK 24 NORTH LAWNDALE | Unverified - Unverified - Partially Verified - Unverified - Unverified - Unverified - Unverified - Partially Verified - | 10/4/1984 - 8/22/1977 - 4/3/1984 - 11/9/1973 - 9/19/1980 - 10/4/1976 - 1/28/1976 - 1/23/1975 - |
| 16-23-216-014-0000 16-15-412-029-0000 16-14-318-028-0000 16-22-226-033-0000 16-24-328-040-0000 16-23-102-001-0000 16-22-17-011-0000 16-22-107-00000 16-22-200-023-0000 16-14-403-020-0000 16-14-306-027-0000 16-13-308-027-0000 16-23-314-032-0000 16-23-314-032-0000 16-23-314-032-0000 16-23-314-032-0000 16-23-300-064-0000 16-23-300-064-0000 16-23-300-064-0000 16-23-300-0000 16-13-308-027-0000 | 1445 S ST LOUIS AVE 4031 W FIFTH AVE 914 SINDEPENDENCE BLVD 1532 S KEELER AVE 3714 W ROOSEVELT RD 1437 S TRUMBULL AVE 3859 W ROOSEVELT RD 1340 S KARLOV AVE 4025 W 16TH ST 1249 S KOSTNER AVE 3232 W FLOURNOY ST 3924 W ROOSEVELT RD 3842 W LEXINGTON ST 3555 W DOUGLAS BLVD 1516 S KENNETH AVE 1654 S DRAKE AVE 4312 W 14TH ST 43107 W LEXINGTON ST | Owned by City | RT-4 RM-5 RT-4 C1-2 RT-4 B3-2 RT-4 B3-2 RT-4 C1-2 RT-4 RT-4 RT-4 RT-4 | 24 WEST GARFIELD PARK 24 WEST GARFIELD PARK 24 NORTH LAWNDALE 24 RORTH LAWNDALE 24 EAST GARFIELD PARK | Unverified - Unverified - Partially Verified - Unverified - Unverified - Unverified - Unverified - Partially Verified - | 10/4/1984 - 8/22/1977 - 4/3/1984 - 11/9/1973 - 9/19/1980 - 10/4/1976 - 1/28/1975 - 1/28/1975 - 10/30/1980 - |
| 16-23-216-014-0000 16-15-412-029-0000 16-14-318-028-0000 16-22-226-033-0000 16-24-328-040-0000 16-23-102-001-0000 16-23-102-001-0000 16-22-213-017-00000 16-22-200-023-0000 16-14-403-020-0000 16-14-326-034-0000 16-14-326-034-0000 16-23-214-032-0000 16-23-214-032-0000 16-23-214-032-0000 16-23-214-032-0000 16-23-3400-064-0000 16-23-3400-064-0000 16-22-213-038-027-0000 16-23-310-032-00000 16-23-310-032-00000 16-23-3110-032-00000 16-23-2110-032-00000 16-23-2110-032-00000 | 1445 S ST LOUIS AVE 4031 W FIFTH AVE 914 SINDEPENDENCE BLVD 1532 S KEELER AVE 3714 W ROOSEVELT RD 1340 S KARLOV AVE 4025 W 16TH ST 1249 S KOSTNER AVE 3232 W FLOURNOY ST 3924 W ROOSEVELT RD 3859 W OOGSEVELT RD 1340 S KARLOV AVE 4025 W 16TH ST 1249 S KOSTNER AVE 3232 W FLOURNOY ST 3924 W ROOSEVELT RD 3842 W LEXINGTON ST 3555 W DOUGLAS BLVD 1516 S KENNETH AVE 1654 S DRAKE AVE 4312 W 14TH ST 3107 W LEXINGTON ST 1816 S PULASKI RD 1340 S INDEPENDENCE BLVD | Owned by City | RT-4 RM-5 RT-4 C1-2 RT-4 B3-2 RT-4 RT-4 C1-2 RT-4 RT-4 RT-4 RT-4 RT-4 RT-4 | 24 WEST GARFIELD PARK 24 WEST GARFIELD PARK 24 NORTH LAWNDALE 24 EAST GARFIELD PARK 24 NORTH LAWNDALE 24 WEST GARFIELD PARK 24 NORTH LAWNDALE | Unverified - Unverified - Partially Verified - Partially Verified - Partially Verified - Partially Verified - Unverified - Partially Verified - Unverified - Unverified - Unverified - Unverified - Unverified - Partially Verified - | 10/4/1984 - 8/22/1977 - 4/3/1984 - 11/9/1973 - 9/19/1980 - 10/4/1976 - 1/28/1976 - 1/23/1975 - |
| 16-23-216-014-0000 16-15-412-029-0000 16-14-318-028-0000 16-22-226-033-0000 16-14-328-040-0000 16-23-107-011-0000 16-23-102-001-0000 16-22-3103-0000 16-14-326-030000 16-14-326-030000 16-14-326-034-0000 16-14-326-034-0000 16-13-308-027-0000 16-23-116-024-0000 16-23-116-024-0000 16-23-116-024-0000 16-23-116-024-0000 16-23-116-024-0000 16-23-116-024-0000 16-23-116-024-0000 16-23-116-024-0000 16-23-116-024-0000 16-23-116-024-0000 16-23-116-024-0000 16-23-116-024-0000 16-23-116-024-0000 16-23-116-024-0000 | 1445 S ST LOUIS AVE 4031 W FIFTH AVE 914 SINDEPENDENCE BLVD 1532 S KEELER AVE 3714 W ROOSEVELT RD 1437 S TRUMBULL AVE 3859 W ROOSEVELT RD 1340 S KARLOV AVE 4025 W 16TH ST 1249 S KOSTNER AVE 3232 W FLOURNOY ST 3924 W ROOSEVELT RD 3842 W LEXINGTON ST 3555 W DOUGLAS BLVD 1516 S KENNETH AVE 4312 W 14TH ST 3107 W LEXINGTON ST 1816 S POLLASKI RD 1340 S INDEPENDENCE BLVD 1540 S INDEPENDENCE BLVD | Owned by City | RT-4 RM-5 RT-4 C1-2 RT-4 B3-2 RT-4 B3-2 RT-4 RT-4 RT-4 RT-4 RT-4 RT-4 RT-4 RT-4 | 24 WEST GARFIELD PARK 24 WEST GARFIELD PARK 24 NORTH LAWNDALE 24 EAST GARFIELD PARK 24 NORTH LAWNDALE 24 WEST GARFIELD PARK 24 NORTH LAWNDALE | Unverified - Unverified - Partially Verified - Unverified - Unverified - Unverified - Unverified - Partially Verified - | 10/4/1984 - 8/22/1977 - 4/3/1984 - 11/9/1973 - 9/19/1980 - 10/4/1976 - 1/28/1975 - 1/28/1975 - 10/30/1980 - |
| 16-23-216-014-0000 16-15-412-029-0000 16-14-318-028-0000 16-22-226-033-0000 16-14-328-040-0000 16-23-107-011-0000 16-23-107-001-0000 16-22-213-017-0000 16-22-200-023-0000 16-14-403-020-0000 16-14-306-034-0000 16-23-214-032-0000 16-23-214-032-0000 16-23-214-032-0000 16-23-214-032-0000 16-23-300-064-0000 16-23-300-064-0000 16-23-310-032-0000 16-23-310-032-0000 16-23-3110-032-0000 16-23-3110-032-0000 16-23-215-003-0000 16-23-215-003-0000 | 1445 S ST LOUIS AVE 4031 W FIFTH AVE 914 SINDEPENDENCE BLVD 1532 S KEELER AVE 3714 W ROOSEVELT RD 1437 S TRUMBULL AVE 3859 W ROOSEVELT RD 1340 S KARLOV AVE 4025 W 16TH ST 1249 S KOSTNER AVE 3232 W FLOURNOY ST 3924 W ROOSEVELT RD 3842 W LEXINGTON ST 3555 W DOUGLAS BLVD 1516 S KENNETH AVE 1654 S DRAKE AVE 4312 W 14TH ST 3107 W LEXINGTON ST 1816 S PULASKIR RD 1340 S INDEPENDENCE BLVD 1510 S KEELER AVE 31510 Y BULASKIR RD 1340 S INDEPENDENCE BLVD | Owned by City | RT-4 RM-5 RT-4 C1-2 RT-4 B3-2 RT-4 B3-2 RT-4 RT-4 RT-4 RT-4 RT-4 RT-4 RT-4 RT-4 | 24 WEST GARFIELD PARK 24 WEST GARFIELD PARK 24 NORTH LAWNDALE 24 FAST GARFIELD PARK 24 NORTH LAWNDALE 26 NORTH LAWNDALE 26 NORTH LAWNDALE 27 NORTH LAWNDALE 28 NORTH LAWNDALE 28 NORTH LAWNDALE | Unverified - Unverified - Partially Verified - Unverified - Unverified - Unverified - Partially Verified - | 10/4/1984 - 8/22/1977 - 4/3/1984 - 11/9/1973 - 9/19/1980 - 10/4/1976 - 1/28/1976 - 1/23/1975 - 10/30/1980 - 11/15/1978 - |
| 16-23-216-014-0000 16-15-412-029-0000 16-14-318-028-0000 16-22-226-033-0000 16-14-328-040-0000 16-23-31-02-001-0000 16-23-3102-001-0000 16-22-213-017-0000 16-22-213-017-0000 16-14-403-020-0000 16-14-326-034-0000 16-14-326-034-0000 16-14-326-034-0000 16-23-214-04-032-0000 16-23-101-032-0000 16-23-101-032-0000 16-22-116-024-0000 16-22-116-024-0000 16-22-116-024-0000 16-22-116-024-0000 16-22-116-024-0000 16-23-31-0000 16-23-31-0000 16-23-31-00000 16-23-31-00000 16-23-31-00000 16-23-31-000000000000000000000000000000000 | 1445 S ST LOUIS AVE 4031 W FIFTH AVE 914 SINDEPENDENCE BLVD 1532 S KEELER AVE 3714 W ROOSEVELT RD 1437 S TRUMBULL AVE 3859 W ROOSEVELT RD 1340 S KARLOV AVE 4025 W 15TH ST 1249 S KOSTNER AVE 3232 W FLOURNOY ST 3924 W ROOSEVELT RD 3842 W LEXINGTON ST 3555 W DOUGLAS BLVD 1516 S KENNETH AVE 1654 S DRAKE AVE 4312 W 14TH ST 3107 W LEXINGTON ST 1816 S PULASKI RD 1340 S INDEPENDENCE BLVD 1510 S KEELER AVE 1510 S KEELER AVE 3517 W DOUGLAS BLVD 1332 S INDEPENDENCE BLVD 1332 S INDEPENDENCE BLVD 1332 S INDEPENDENCE BLVD | Owned by City | RT-4 RM-5 RT-4 C1-2 RT-4 B3-2 RT-4 B3-2 RT-4 RT-4 RT-4 RT-4 RT-4 RT-4 RT-4 RT-4 | 24 WEST GARFIELD PARK 24 WEST GARFIELD PARK 24 NORTH LAWNDALE 24 EAST GARFIELD PARK 24 NORTH LAWNDALE 24 WEST GARFIELD PARK 24 NORTH LAWNDALE | Unverified - Unverified - Partially Verified - Unverified - Unverified - Unverified - Unverified - Unverified - Partially Verified - | 10/4/1984 - 8/22/1977 - 4/3/1984 - 11/9/1973 - 9/19/1980 - 10/4/1976 - 1/28/1976 - 1/23/1975 - 10/30/1980 - 11/15/1978 - |
| 16-23-216-014-0000 16-15-412-029-0000 16-14-318-028-0000 16-12-318-028-0000 16-14-328-040-0000 16-23-217-011-0000 16-23-102-001-0000 16-22-213-017-00000 16-22-213-017-00000 16-14-430-30000 16-14-430-30000 16-14-430-00000 16-14-326-034-0000 16-13-308-027-0000 16-23-214-0000 16-23-214-0000 16-23-214-0000 16-23-215-00000 16-23-215-00000 16-23-215-00000 16-23-215-00000 16-23-215-000000 16-23-215-00000000000000000000000000000000000 | 1445 S ST LOUIS AVE 4031 W FIFTH AVE 914 SINDEPENDENCE BLVD 1532 S KEELER AVE 3714 W ROOSEVELT RD 1437 S TRUMBULL AVE 3859 W ROOSEVELT RD 1340 S KARLOV AVE 4025 W 16TH ST 1249 S KOSTNER AVE 3232 W FLOURNOY ST 3924 W ROOSEVELT RD 3842 W LEXINGTON ST 3555 W DOUGLAS BLVD 1516 S KENNETH AVE 1654 S DRAKE AVE 4312 W 14TH ST 3107 W LEXINGTON ST 1816 S PULASKI RD 1405 S INDEPENDENCE BLVD 1510 S KEELER AVE 3517 W DOUGLAS BLVD 1532 S INDEPENDENCE BLVD 1532 S INDEPENDENCE BLVD 1432 S PULASKI RD | Owned by City | RT-4 RM-5 RT-4 C1-2 RT-4 B3-2 RT-4 B3-2 RT-4 RT-4 RT-4 RT-4 RT-4 RT-4 RT-4 RT-4 | 24 WEST GARFIELD PARK 24 WEST GARFIELD PARK 24 NORTH LAWNDALE 24 EAST GARFIELD PARK 24 NORTH LAWNDALE | Unverified - Unverified - Partially Verified - Unverified - Unverified - Unverified - Unverified - Unverified - Partially Verified - | 10/4/1984 - 8/22/1977 - 4/3/1984 - 11/9/1973 - 9/19/1980 - 10/4/1976 - 1/28/1976 - 1/23/1975 - 10/30/1980 - 11/15/1978 - |
| 16-23-216-014-0000 16-15-412-029-0000 16-14-318-028-0000 16-24-226-033-0000 16-14-328-040-0000 16-23-217-011-0000 16-23-102-001-0000 16-22-213-017-0000 16-22-200-023-0000 16-14-403-020-0000 16-14-306-027-0000 16-23-214-032-0000 16-23-214-032-0000 16-23-214-032-0000 16-23-214-032-0000 16-23-214-032-0000 16-23-215-032-0000 16-23-215-033-0000 16-23-215-033-0000 16-23-215-033-0000 16-23-215-033-0000 16-23-215-033-0000 16-23-215-033-0000 16-23-215-033-0000 16-23-215-033-0000 16-23-215-033-0000 16-23-215-033-0000 16-23-215-033-0000 16-23-215-033-0000 16-23-215-033-0000 16-23-215-033-0000 16-23-215-033-0000 16-23-215-033-0000 16-23-215-033-0000 | 1445 S ST LOUIS AVE 4031 W FIFTH AVE 914 SINDEPENDENCE BLVD 1532 S KEELER AVE 3714 W ROOSEVELT RD 1437 S TRUMBULL AVE 3859 W ROOSEVELT RD 1340 S KARLOV AVE 4025 W 16TH ST 1249 S KOSTNER AVE 3232 W FLOURNOY ST 3924 W ROOSEVELT RD 3842 W LEXINGTON ST 3555 W DOUGLAS BLVD 1516 S KENNETH AVE 4312 W 14TH ST 3107 W LEXINGTON ST 1816 S PULASKI RD 1340 S INDEPENDENCE BLVD 1510 S KEELER AVE 3317 W DOUGLAS BLVD 1332 S INDEPENDENCE BLVD 1332 S INDEPENDENCE BLVD 1332 S INDEPENDENCE BLVD 1332 S INDEPENDENCE BLVD 1335 S TRUMBULL AVE 1337 S KOMENSKY AVE 1409 S KENNETH AVE | Owned by City | RT-4 RM-5 RT-4 C1-2 RT-4 B3-2 RT-4 B3-2 RT-4 RT-4 RT-4 RT-4 RT-4 RT-4 RT-4 RT-4 | 24 WEST GARFIELD PARK 24 WEST GARFIELD PARK 24 NORTH LAWNDALE 24 EAST GARFIELD PARK 24 NORTH LAWNDALE 24 WEST GARFIELD PARK 24 NORTH LAWNDALE | Unverified - Unverified - Partially Verified - Unverified - Unverified - Unverified - Unverified - Partially Verified - | 10/4/1984 - 8/22/1977 - 4/3/1984 - 11/9/1973 - 9/19/1980 - 10/4/1976 - 1/28/1976 - 1/23/1975 - 10/30/1980 - 11/15/1978 - |
| 16-23-216-014-0000 16-15-412-029-0000 16-14-318-028-0000 16-22-226-033-0000 16-14-328-040-0000 16-23-102-001-0000 16-23-102-001-0000 16-22-213-017-0000 16-22-213-017-0000 16-22-200-023-0000 16-14-403-020-0000 16-14-306-027-0000 16-23-214-032-0000 16-23-214-032-0000 16-23-214-032-0000 16-23-214-032-0000 16-23-215-030000 16-23-110-032-0000 16-23-110-032-0000 16-23-110-032-0000 16-23-215-03-0000 16-23-215-03-0000 16-23-215-03-0000 16-23-215-03-0000 16-23-215-03-0000 16-23-215-03-0000 16-23-215-03-0000 16-23-215-03-0000 16-23-215-03-0000 16-23-215-03-0000 16-23-215-03-0000 16-23-215-03-0000 16-23-215-03-0000 16-23-215-03-0000 16-23-215-03-0000 | 1445 S ST LOUIS AVE 4031 W FIFTH AVE 914 SINDEPENDENCE BLVD 1532 S KEELER AVE 3714 W ROOSEVELT RD 1437 S TRUMBULL AVE 3859 W ROOSEVELT RD 1340 S KARLOV AVE 4025 W 16TH ST 1249 S KOSTNER AVE 3232 W FLOURNOY ST 3924 W ROOSEVELT RD 3842 W LEXINGTON ST 3555 W DOUGLAS BLVD 1516 S KENNETH AVE 1654 S DRAKE AVE 4312 W 14TH ST 3107 W LEXINGTON ST 1816 S PULASKI RD 1340 S INDEPENDENCE BLVD 1332 S TRUMBULL AVE 1337 S KOMENSKY AVE 1409 S KENNETH AVE 1409 S KENNETH AVE | Owned by City | RT-4 RM-5 RT-4 C1-2 RT-4 B3-2 RT-4 RT-4 RT-4 RT-4 RT-4 RT-4 RT-4 RT-4 | 24 WEST GARFIELD PARK 24 WEST GARFIELD PARK 24 NORTH LAWNDALE 24 EAST GARFIELD PARK 24 NORTH LAWNDALE | Unverified - Unverified - Partially Verified - Unverified - Unverified - Unverified - Partially Verified - | 10/4/1984 - 8/22/1977 - 4/3/1984 - 11/9/1973 - 9/19/1980 - 10/4/1976 - 1/28/1976 - 1/23/1975 - 10/30/1980 - 11/15/1978 - 9/1/1989 - |
| 16-23-216-014-0000 16-15-412-029-0000 16-14-318-028-0000 16-12-318-028-0000 16-14-328-040-0000 16-23-217-011-0000 16-23-102-001-0000 16-22-213-017-00000 16-22-213-017-00000 16-14-430-30000 16-14-430-30000 16-14-326-034-0000 16-14-326-034-0000 16-23-214-0000 16-23-214-0000 16-23-214-0000 16-23-215-00000 16-23-215-00000 16-23-215-00000 16-23-215-00000 16-23-215-00000 16-23-215-003-00000 16-23-215-003-00000 16-23-215-003-00000 16-23-215-003-00000 16-23-215-003-00000 16-23-215-003-00000 16-23-215-003-00000 16-23-215-003-00000 16-23-215-003-00000 16-23-215-003-00000 16-23-215-003-00000 16-23-215-003-00000 16-23-215-003-00000 16-23-215-003-00000 16-23-215-003-00000 16-23-215-003-00000 16-23-215-003-00000 16-23-215-003-000000 16-23-215-003-000000 | 1445 S ST LOUIS AVE 4031 W FIFTH AVE 914 SINDEPENDENCE BLVD 1532 S KEELER AVE 3714 W ROOSEVELT RD 1437 S TRUMBULL AVE 3859 W ROOSEVELT RD 1340 S KARLOV AVE 4025 W 16TH ST 1249 S KOSTNER AVE 3232 W FLOURNOY ST 3924 W ROOSEVELT RD 3842 W LEXINGTON ST 3555 W DOUGLAS BLVD 1516 S KENNETH AVE 1654 S DRAKE AVE 4312 W 14TH ST 3107 W LEXINGTON ST 1816 S PULASKI RD 1340 S INDEPENDENCE BLVD 1510 S KEELER AVE 3517 W DOUGLAS BLVD 1332 S INDEPENDENCE BLVD 1432 S PULASKI RD 1550 S TRUMBULL AVE 1337 S KOMENSKY AVE 1409 S KENNETH AVE 1409 S KENNETH AVE 1534 S KILBOURN AVE 1534 S KILBOURN AVE | Owned by City | RT-4 RM-5 RT-4 C1-2 RT-4 B3-2 RT-4 B3-2 RT-4 RT-4 RT-4 RT-4 RT-4 RT-4 RT-4 RT-4 | 24 WEST GARFIELD PARK 24 WEST GARFIELD PARK 24 NORTH LAWNDALE 24 EAST GARFIELD PARK 24 NORTH LAWNDALE | Unverified - Unverified - Partially Verified - Unverified - Unverified - Unverified - Unverified - Unverified - Partially Verified - Unverified - Partially Verified - Unverified - Partially Verified - | 10/4/1984 - 8/22/1977 - 4/3/1984 - 11/9/1973 - 9/19/1980 - 10/4/1976 - 1/28/1976 - 1/23/1975 - 10/30/1980 - 11/15/1978 - |
| 16-23-216-014-0000 16-15-412-029-0000 16-14-318-028-0000 16-24-226-033-0000 16-14-328-040-0000 16-23-217-011-0000 16-23-102-001-0000 16-22-213-017-0000 16-22-200-023-0000 16-14-403-020-0000 16-14-36-034-0000 16-14-36-034-0000 16-23-214-032-00000 16-23-214-032-00000 16-23-214-032-00000 16-23-214-032-00000 16-23-215-032-00000 16-23-215-033-00000 16-23-215-033-00000 16-23-215-033-00000 16-23-215-033-00000 16-23-215-033-00000 16-23-215-033-00000 16-23-215-033-00000 16-23-215-033-00000 16-23-215-033-00000 16-23-215-033-00000 16-23-215-033-00000 16-23-215-033-00000 16-23-215-033-00000 16-23-215-033-00000 16-23-215-033-00000 16-23-215-033-00000 16-23-215-033-00000 16-23-215-033-00000 16-23-215-033-00000 16-23-215-033-00000 16-23-215-033-00000 16-23-2110-033-000000 16-23-2110-033-000000 16-23-2110-033-000000 16-23-2110-033-000000 16-23-2110-033-0000000 16-23-2110-033-000000000000000000000000000 | 1445 S ST LOUIS AVE 4031 W FIFTH AVE 914 SINDEPENDENCE BLVD 1532 S KEELER AVE 3714 W ROOSEVELT RD 1437 S TRUMBULL AVE 3859 W ROOSEVELT RD 1340 S KARLOV AVE 4025 W 16TH ST 1249 S KOSTNER AVE 3232 W FLOURNOY ST 3924 W ROOSEVELT RD 3842 W FLOURNOY ST 3924 W ROOSEVELT RD 3842 W LEXINGTON ST 3555 W DOUGLAS BLVD 1516 S KENNETH AVE 1654 S DRAKE AVE 4312 W 14TH ST 13107 W LEXINGTON ST 1816 S PULASKI RD 1340 S INDEPENDENCE BLVD 1510 S KEELER AVE 3517 W DOUGLAS BLVD 1332 S INDEPENDENCE BLVD 1332 S INDEPENDENCE BLVD 1432 S PULASKI RD 1550 S TRUMBULL AVE 1337 S KOMENSKY AVE 1409 S KENNETH AVE 1534 S KILBOURN AVE 1346 S KEELER AVE 1546 S KEELER AVE 1546 S KENNETH AVE 1548 S KEILER AVE 1548 S KEILER AVE 1548 S KEILER AVE 1549 S KENNETH AVE 1548 S KEILER AVE 1546 S KEELER AVE 1540 S KEELER AVE | Owned by City | RT-4 RM-5 RT-4 C1-2 RT-4 B3-2 RT-4 RT-4 RT-4 RT-4 RT-4 RT-4 RT-4 RT-4 | 24 WEST GARFIELD PARK 24 WEST GARFIELD PARK 24 NORTH LAWNDALE 25 NORTH LAWNDALE 26 NORTH LAWNDALE 27 NORTH LAWNDALE 28 NORTH LAWNDALE 28 NORTH LAWNDALE 29 NORTH LAWNDALE 20 NORTH LAWNDALE 24 NORTH LAWNDALE 25 NORTH LAWNDALE 26 NORTH LAWNDALE 27 NORTH LAWNDALE 28 NORTH LAWNDALE 29 NORTH LAWNDALE 20 NORTH LAWNDALE 21 NORTH LAWNDALE 21 NORTH LAWNDALE 22 NORTH LAWNDALE 24 NORTH LAWNDALE 25 NORTH LAWNDALE 26 NORTH LAWNDALE 27 NORTH LAWNDALE 27 NORTH LAWNDALE 27 NORTH LAWNDALE 28 NORTH LAWNDALE 29 NORTH LAWNDALE 20 NORTH LAWNDALE 20 NORTH LAWNDALE 20 NORTH LAWNDALE 20 NORTH LAWNDALE 21 NORTH LAWNDALE 24 NORTH LAWNDALE 25 NORTH LAWNDALE 26 NORTH LAWNDALE 27 NORTH LAWNDALE 27 NORTH LAWNDALE 27 NORTH LAWNDALE 27 NORTH LAWNDALE 28 NORTH LAWNDALE 27 N | Unverified - Unverified - Partially Verified - Unverified - Unverified - Unverified - Partially Verified - Unverified - Partially Verified - Unverified - Unverified - Partially Verified - Unverified - Partially Verified - | 10/4/1984 - 8/22/1977 - 4/3/1984 - 11/9/1973 - 9/19/1980 - 10/4/1976 - 1/28/1976 - 1/23/1975 - 10/30/1980 - 11/15/1978 - 9/1/1989 - |
| 16-23-216-014-0000 16-15-412-029-0000 16-14-318-028-0000 16-22-226-033-0000 16-14-328-040-0000 16-23-102-001-0000 16-23-102-001-0000 16-22-3103-0000 16-22-407-001-0000 16-22-200-023-0000 16-14-303-020-0000 16-14-326-034-0000 16-14-326-034-0000 16-23-101-0000 16-23-101-0000 16-23-101-0000 16-23-101-0000 16-23-101-00000 16-23-101-0000 16-23-101-0000 16-23-101-0000 16-23-110-0000 16-23-110-0000 16-23-110-0000 16-23-110-0000 16-23-110-0000 16-23-110-0000 16-23-110-0000 16-23-110-0000 16-23-110-0000 16-23-110-0000 16-23-110-0000 16-23-110-0000 16-23-110-0000 16-23-110-00000 16-23-110-0000 16-23-110-00000 16-23-110-00000 16-23-110-00000 16-23-110-00000 16-23-110-00000 16-23-110-00000 16-23-110-000000 16-23-110-000000 16-23-110-000000 16-23-110-00000000000000000000000000000000 | 1445 S ST LOUIS AVE 4031 W FIFTH AVE 914 SINDEPENDENCE BLVD 1532 S KEELER AVE 3714 W ROOSEVELT RD 1437 S TRUMBULL AVE 3859 W ROOSEVELT RD 1340 S KARLOV AVE 4025 W 16TH ST 1249 S KOSTNER AVE 3232 W FLOURNOY ST 3924 W ROOSEVELT RD 3842 W LEXINGTON ST 3555 W DOUGLAS BLVD 1516 S KENNETH AVE 1654 S DRAKE AVE 4312 W 14TH ST 3107 W LEXINGTON ST 1816 S PULASKI RD 1340 S INDEPENDENCE BLVD 1530 S KEELER AVE 3517 W DOUGLAS BLVD 1332 S INDEPENDENCE BLVD 1332 S INDEPENDENCE BLVD 1332 S INDEPENDENCE BLVD 1333 S INDEPENDENCE BLVD 1335 S TRUMBULL AVE 1337 S KOMENSKY AVE 1409 S KENNETH AVE 1534 S KILBOURN AVE 1346 S KEELER AVE 1360 S KEELER AVE | Owned by City | RT-4 RM-5 RT-4 C1-2 RT-4 B3-2 RT-4 RT-4 RT-4 RT-4 RT-4 RT-4 RT-4 RT-4 | 24 WEST GARFIELD PARK 24 WEST GARFIELD PARK 24 NORTH LAWNDALE 25 NORTH LAWNDALE 26 NORTH LAWNDALE 27 NORTH LAWNDALE 28 NORTH LAWNDALE 28 NORTH LAWNDALE 29 NORTH LAWNDALE 24 NORTH LAWNDALE 24 NORTH LAWNDALE | Unverified - Unverified - Partially Verified - Unverified - Unverified - Unverified - Partially Verified - Unverified - Partially Verified - Unverified - Partially Verified - Unverified - Unverified - Partially Verified - Unverified - Partially Verified - Partially Verified - Unverified - Unverified - Unverified - Partially Verified - Partially Verified - Unverified - Unverified - Partially Verified - Partially Verified - Partially Verified - Unverified - | 10/4/1984 - 8/22/1977 - 4/3/1984 - 11/9/1973 - 9/19/1980 - 10/4/1976 - 1/28/1976 - 1/23/1975 - 10/30/1980 - 11/15/1978 - 9/1/1989 - |
| 16-23-216-014-0000 16-15-412-029-0000 16-14-318-028-0000 16-12-318-028-0000 16-14-328-040-0000 16-23-217-011-0000 16-23-102-001-0000 16-22-213-017-00000 16-22-213-017-00000 16-14-326-00000 16-14-326-00000 16-14-326-00000 16-13-308-027-0000 16-23-114-032-0000 16-23-114-032-0000 16-23-114-032-0000 16-23-116-024-0000 16-23-116-024-0000 16-23-116-024-0000 16-23-116-024-0000 16-23-116-024-0000 16-23-116-024-0000 16-23-116-024-0000 16-23-116-024-0000 16-23-116-032-0000 16-23-116-032-0000 16-23-116-030-0000 16-23-116-030-0000 16-23-116-030-0000 16-23-116-030-0000 16-23-116-030-0000 16-23-116-030-0000 16-23-116-030-0000 16-23-116-030-0000 16-23-116-030-0000 16-23-116-030-0000 16-23-116-030-0000 16-23-112-000000 16-23-112-000000 16-23-112-000000 16-23-112-0000000 16-23-112-00000000000000000000000000000000 | 1445 S ST LOUIS AVE 4031 W FIFTH AVE 914 SINDEPENDENCE BLVD 1532 S KEELER AVE 3714 W ROOSEVELT RD 1437 S TRUMBULL AVE 3859 W ROOSEVELT RD 1340 S KARLOV AVE 4025 W 16TH ST 1249 S KOSTNER AVE 3232 W FLOURNOY ST 3924 W ROOSEVELT RD 3842 W LEXINGTON ST 3555 W DOUGLAS BLVD 1516 S KENNETH AVE 1654 S DRAKE AVE 4312 W 14TH ST 3107 W LEXINGTON ST 1816 S PULASKI RD 1340 S INDEPENDENCE BLVD 1510 S KEELER AVE 3517 W DOUGLAS BLVD 1332 S INDEPENDENCE BLVD 1432 S PULASKI RD 1550 S TRUMBULL AVE 1337 S KOMENSKY AVE 1409 S KENNETH AVE 1534 S KILBOURN AVE 1534 S KILBOURN AVE 1346 S KEELER AVE 4008 W TAYLOR ST 1303 S LAWNDALE AVE | Owned by City | RT-4 RM-5 RT-4 C1-2 RT-4 B3-2 RT-4 B3-2 RT-4 RT-4 RT-4 RT-4 RT-4 RT-4 RT-4 RT-4 | 24 WEST GARFIELD PARK 24 WEST GARFIELD PARK 24 NORTH LAWNDALE 24 EAST GARFIELD PARK 24 NORTH LAWNDALE | Unverified - Unverified - Partially Verified - Unverified - Unverified - Unverified - Unverified - Partially Verified - Unverified - Partially Verified - Unverified - Partially Verified - Partially Verified - Partially Verified - Partially Verified - Unverified - | 10/4/1984 - 8/22/1977 - 4/3/1984 - 11/9/1973 - 10/4/1976 - 1/28/1976 - 1/28/1975 - 10/30/1980 - 11/15/1978 - 9/1/1989 - |
| 16-23-216-014-0000 16-15-412-029-0000 16-14-318-028-0000 16-24-226-033-0000 16-14-328-040-0000 16-23-217-011-0000 16-23-102-001-0000 16-22-213-017-0000 16-22-200-023-0000 16-14-403-020-0000 16-14-36-034-0000 16-14-36-034-0000 16-23-214-032-00000 16-23-214-032-00000 16-23-214-032-00000 16-23-214-032-00000 16-23-116-024-00000 16-23-215-030-00000 16-23-215-030-00000 16-23-215-030-00000 16-23-215-030-00000 16-23-215-030-00000 16-23-215-030-000000000000000000000000000000000 | 1445 S ST LOUIS AVE 4031 W FIFTH AVE 914 SINDEPENDENCE BLVD 1532 S KEELER AVE 3714 W ROOSEVELT RD 1437 S TRUMBULL AVE 3859 W ROOSEVELT RD 1340 S KARLOV AVE 4025 W 16TH ST 1249 S KOSTNER AVE 3232 W FLOURNOY ST 3924 W ROOSEVELT RD 3842 W LEXINGTON ST 3555 W DOUGLAS BLVD 1516 S KENNETH AVE 1654 S DRAKE AVE 4312 W 14TH ST 3107 W LEXINGTON ST 1816 S PULASKI RD 1340 S INDEPENDENCE BLVD 1510 S KEELER AVE 3517 W DOUGLAS BLVD 1332 S INDEPENDENCE BLVD 1332 S INDEPENDENCE BLVD 1332 S INDEPENDENCE BLVD 1435 S PULASKI RD 1550 S TRUMBULL AVE 1337 S KOMENSKY AVE 1409 S KENNETH AVE 1534 S KILBOURN AVE 1346 S KEELER AVE 3160 S TRUMBULL AVE 1534 S KILBOURN AVE 1346 S KEELER AVE 3160 S TRUMBULL AVE 1536 S KEELER AVE 317 S KOMENSKY AVE 1409 S KENNETH AVE 1534 S KILBOURN AVE 1346 S KEELER AVE 4008 W TAYLOR ST 1303 S LAWNDALE AVE 4533 W ROOSEVELT RD | Owned by City | RT-4 RM-5 RT-4 C1-2 RT-4 B3-2 RT-4 B3-2 RT-4 RT-4 RT-4 RT-4 RT-4 RT-4 RT-4 RT-4 | 24 WEST GARFIELD PARK 24 WEST GARFIELD PARK 24 NORTH LAWNDALE | Unverified - Unverified - Partially Verified - Unverified - Unverified - Unverified - Unverified - Partially Verified - Unverified - Partially Verified - Unverified - Unverified - Unverified - Unverified - Unverified - Partially Verified - Unverified - Unverified - Partially Verified - Unverified - Unverified - Unverified - Partially Verified - Unverified - Unverified - Partially Verified - | 10/4/1984 - 8/22/1977 - 4/3/1984 - 11/9/1973 - 9/19/1980 - 10/4/1976 - 1/28/1976 - 1/23/1975 - 10/30/1980 - 11/15/1978 - 9/1/1989 - |
| 16-23-216-014-0000 16-15-412-029-0000 16-14-318-028-0000 16-22-226-033-0000 16-14-328-040-0000 16-23-102-001-0000 16-23-102-001-0000 16-22-3103-0000 16-22-200-023-0000 16-14-326-034-0000 16-14-403-020-0000 16-14-326-034-0000 16-13-308-027-0000 16-23-110-020-0000 16-23-110-020-0000 16-23-110-020-0000 16-23-110-032-0000 16-23-110-032-0000 16-23-110-032-0000 16-23-110-032-0000 16-23-110-032-0000 16-23-110-032-0000 16-23-110-032-0000 16-23-110-030-0000 16-23-110-030-0000 16-23-110-030-0000 16-23-111-032-0000 16-23-111-032-0000 16-23-111-032-0000 16-23-111-032-0000 16-23-111-032-0000 16-23-111-032-0000 16-23-111-032-0000 16-23-111-032-0000 16-23-111-032-0000 16-23-111-032-0000 16-23-112-002-0000 16-23-112-002-0000 16-23-112-002-0000 16-23-112-002-0000 16-23-112-002-0000 16-23-112-002-0000 16-23-112-002-0000 16-23-112-002-0000 16-23-112-002-0000 | 1445 S ST LOUIS AVE 4031 W FIFTH AVE 914 SINDEPENDENCE BLVD 1532 S KEELER AVE 3714 W ROOSEVELT RD 1437 S TRUMBULL AVE 3859 W ROOSEVELT RD 1340 S KARLOV AVE 4025 W 16TH ST 1249 S KOSTNER AVE 2322 W FLOURNOY ST 3924 W ROOSEVELT RD 3842 W LEXINGTON ST 3555 W DOUGLAS BLVD 1516 S KENNETH AVE 1654 S DRAKE AVE 4312 W 14TH ST 3107 W LEXINGTON ST 1816 S PULASKI RD 1340 S INDEPENDENCE BLVD 1510 S KEELER AVE 1517 W DOUGLAS BLVD 1332 S INDEPENDENCE BLVD 1332 S INDEPENDENCE BLVD 1432 S PULASKI RD 1332 S INDEPENDENCE BLVD 1432 S PULASKI RD 1433 S KOMENSKY AVE 1409 S KENNETH AVE 1337 S KOMENSKY AVE 1409 S KENNETH AVE 1334 S KLIBOURN AVE 1346 S KEELER AVE 4008 W TAYLOR ST 1303 S LAWNDALE AVE 1507 S LAWNDALE AVE | Owned by City | RT-4 RM-5 RT-4 C1-2 RT-4 B3-2 RT-4 RT-4 RT-4 RT-4 RT-4 RT-4 RT-4 RT-4 | 24 WEST GARFIELD PARK 24 WEST GARFIELD PARK 24 NORTH LAWNDALE 24 EAST GARFIELD PARK 24 NORTH LAWNDALE 25 NORTH LAWNDALE 26 NORTH LAWNDALE 27 NORTH LAWNDALE 28 NORTH LAWNDALE | Unverified - Unverified - Partially Verified - Unverified - Unverified - Unverified - Partially Verified - Unverified - Partially Verified - | 10/4/1984 - 8/22/1977 - 4/3/1984 - 11/9/1973 - 9/19/1980 - 10/4/1976 - 1/28/1976 - 1/23/1975 - 10/30/1980 - 11/15/1978 - 9/1/1989 - 12/23/1987 - |
| 16-23-216-014-0000 16-15-412-029-0000 16-14-318-028-0000 16-12-318-028-0000 16-14-328-040-0000 16-22-226-033-0000 16-23-102-001-0000 16-22-110-010-0000 16-22-13-017-00000 16-22-200-023-0000 16-14-36-034-0000 16-14-36-034-0000 16-14-36-034-0000 16-14-36-034-0000 16-23-114-032-0000 16-23-110-032-0000 16-23-10-0000 16-23-10-0000 16-23-10-0000 16-23-110-032-0000 16-23-215-032-0000 16-23-215-032-0000 16-23-215-032-0000 16-23-110-032-0000 16-23-110-032-0000 16-23-110-032-0000 16-23-110-032-0000 16-23-110-032-0000 16-23-112-002-0000 16-23-112-002-0000 16-23-112-002-0000 16-23-112-002-0000 16-23-112-002-0000 16-23-112-002-0000 16-23-112-002-0000 16-23-112-002-0000 16-23-112-002-0000 16-23-112-002-0000 16-23-112-002-0000 16-23-112-002-0000 16-23-112-002-0000 16-23-112-002-0000 16-23-112-002-0000 16-23-112-002-0000 16-23-112-002-0000 16-23-112-002-0000 16-23-115-000000 16-23-115-000000 16-23-115-000000 | 1445 S ST LOUIS AVE 4031 W FIFTH AVE 914 SINDEPENDENCE BLVD 1532 S KEELER AVE 3714 W ROOSEVELT RD 1437 S TRUMBULL AVE 3859 W ROOSEVELT RD 1340 S KARLOV AVE 4025 W 16TH ST 1249 S KOSTNER AVE 3232 W FLOURNOY ST 3924 W ROOSEVELT RD 3842 W LEXINGTON ST 3555 W DOUGLAS BLVD 1516 S KENNETH AVE 1654 S DRAKE AVE 4312 W 14TH ST 3107 W LEXINGTON ST 1816 S PULASKI RD 1340 S INDEPENDENCE BLVD 1510 S KEELER AVE 3517 W DOUGLAS BLVD 1332 S INDEPENDENCE BLVD 1432 S PULASKI RD 1550 S TRUMBULL AVE 1337 S KOMENSKY AVE 1409 S KENNETH AVE 1534 S KILBOURN AVE 1346 S KEELER AVE 4008 W TAYLOR ST 1303 S LAWNDALE AVE 4353 W ROOSEVELT RD 1437 S DRAKE AVE | Owned by City | RT-4 RM-5 RT-4 C1-2 RT-4 B3-2 RT-4 B3-2 RT-4 RT-4 RT-4 RT-4 RT-4 RT-4 RT-4 RT-4 | 24 WEST GARFIELD PARK 24 WEST GARFIELD PARK 24 NORTH LAWNDALE 26 EAST GARFIELD PARK 27 NORTH LAWNDALE 28 WEST GARFIELD PARK 29 NORTH LAWNDALE 29 NORTH LAWNDALE 20 NORTH LAWNDALE 21 NORTH LAWNDALE 24 NORTH LAWNDALE 24 NORTH LAWNDALE 24 NORTH LAWNDALE 25 NORTH LAWNDALE 26 NORTH LAWNDALE 27 NORTH LAWNDALE 28 NORTH LAWNDALE 29 NORTH LAWNDALE 20 NORTH LAWNDALE 21 NORTH LAWNDALE 24 NORTH LAWNDALE 24 NORTH LAWNDALE 25 NORTH LAWNDALE 26 NORTH LAWNDALE 27 NORTH LAWNDALE 28 NORTH LAWNDALE 29 NORTH LAWNDALE 24 NORTH LAWNDALE 24 NORTH LAWNDALE 25 NORTH LAWNDALE 26 NORTH LAWNDALE 27 NORTH LAWNDALE 28 NORTH LAWNDALE 29 NORTH LAWNDALE 24 NORTH LAWNDALE 24 NORTH LAWNDALE 25 NORTH LAWNDALE 26 NORTH LAWNDALE 27 NORTH LAWNDALE 28 NORTH LAWNDALE 29 NORTH LAWNDALE 20 NORTH LAWNDALE 21 NORTH LAWNDALE 24 NORTH LAWNDALE 24 NORTH LAWNDALE 25 NORTH LAWNDALE 26 NORTH LAWNDALE 27 NORTH LAWNDALE 28 NORTH LAWNDALE 29 NORTH LAWNDALE 20 NORTH LAWNDALE 21 NORTH LAWNDALE 22 NORTH LAWNDALE 24 NORTH LAWNDALE | Unverified - Unverified - Partially Verified - Unverified - Unverified - Unverified - Partially Verified - Unverified - Partially Verified - Unverified - Partially Verified - Partially Verified - Unverified - Partially Verified - Unverified - Unverified - Unverified - Unverified - Unverified - Unverified - Partially Verified - | 10/4/1984 - 8/22/1977 - 4/3/1984 - 11/9/1973 - 10/4/1976 - 1/28/1976 - 1/28/1975 - 10/30/1980 - 11/15/1978 - 9/1/1989 - |
| 16-23-216-014-0000 16-15-412-029-0000 16-14-318-028-0000 16-24-226-033-0000 16-24-328-040-0000 16-23-217-011-0000 16-23-102-001-0000 16-22-213-017-0000 16-22-200-023-0000 16-14-403-020-0000 16-14-306-027-0000 16-14-306-027-0000 16-23-214-032-0000 16-23-214-032-0000 16-23-214-032-0000 16-23-214-032-0000 16-23-116-024-0000 16-23-110-032-0000 16-23-110-032-0000 16-23-110-032-0000 16-23-215-033-0000 16-23-215-033-0000 16-23-215-033-0000 16-23-215-033-0000 16-23-110-032-0000 16-23-110-032-0000 16-23-112-002-0000 16-23-112-002-0000 16-23-112-002-0000 16-23-112-002-0000 16-23-112-002-0000 16-23-112-002-0000 16-23-112-002-0000 16-23-112-002-0000 16-23-112-002-0000 16-23-112-002-0000 16-23-112-002-0000 16-23-112-002-0000 16-23-112-002-0000 16-23-112-002-0000 16-23-215-015-0000 16-23-215-015-0000 16-23-215-015-0000 16-23-215-015-0000 16-23-215-015-0000 16-23-2400-040-0000 16-23-400-025-0000 | 1445 S ST LOUIS AVE 4031 W FIFTH AVE 914 SINDEPENDENCE BLVD 1532 S KEELER AVE 3714 W ROOSEVELT RD 1340 S KARLOV AVE 4025 W 16TH ST 1249 S KOSTNER AVE 3232 W FLOURNOY ST 3924 W ROOSEVELT RD 3842 W LEXINGTON ST 3924 W ROOSEVELT RD 3842 W LEXINGTON ST 3555 W DOUGLAS BLVD 1516 S KENNETH AVE 4312 W 14TH ST 3107 W LEXINGTON ST 1816 S PULASKI RD 1340 S INDEPENDENCE BLVD 1510 S KEELER AVE 3317 W DOUGLAS BLVD 1332 S INDEPENDENCE BLVD 1332 S INDEPENDENCE BLVD 1332 S INDEPENDENCE BLVD 1332 S INDEPENDENCE BLVD 1335 S TRUMBULL AVE 1337 S KOMENSKY AVE 1409 S KENNETH AVE 1534 S KILBOURN AVE 1346 S KEELER AVE 4008 W TAYLOR ST 1303 S LAWNDALE AVE 4353 W ROOSEVELT RD 1437 S DRAKE AVE 43533 W ROOSEVELT RD 1437 S DRAKE AVE 4041 W 16TH ST 1610 S TRUMBULL AVE | Owned by City | RT-4 RM-5 RT-4 C1-2 RT-4 B3-2 RT-4 RT-4 RT-4 RT-4 RT-4 RT-4 RT-4 RT-4 | 24 WEST GARFIELD PARK 24 WEST GARFIELD PARK 24 NORTH LAWNDALE 25 NORTH LAWNDALE 26 NORTH LAWNDALE 26 NORTH LAWNDALE 27 NORTH LAWNDALE 28 NORTH LAWNDALE | Unverified - Unverified - Partially Verified - Unverified - Unverified - Unverified - Unverified - Partially Verified - Unverified - Partially Verified - | 10/4/1984 - 8/22/1977 - 4/3/1984 - 11/9/1973 - 9/19/1980 - 10/4/1976 - 1/28/1976 - 1/23/1975 - 10/30/1980 - 11/15/1978 - 9/1/1989 - 12/23/1987 - |
| 16-23-216-014-0000 16-15-412-029-0000 16-14-318-028-0000 16-24-318-028-0000 16-24-328-040-0000 16-23-102-001-0000 16-23-102-001-0000 16-22-13-107-0000 16-22-200-023-0000 16-14-326-034-0000 16-14-430-0000 16-14-436-027-0000 16-23-101-0000 16-23-101-0000 16-23-101-0000 16-23-101-0000 16-23-101-0000 16-23-101-0000 16-23-101-0000 16-23-101-0000 16-23-101-0000 16-23-101-0000 16-23-101-0000 16-23-11-0000 16-23-11-0000 16-23-11-0000 16-23-11-0000 16-23-11-0000 16-23-11-0000 16-23-11-0000 16-23-11-0000 16-23-11-0000 16-23-11-00000 16-23-11-00000 16-23-11-00000 16-23-11-0000000 16-23-11-000000 16-23-11-0000000 16-23-11-0000000 16-23-11-000000000000000000000000000000000 | 1445 S ST LOUIS AVE 4031 W FIFTH AVE 9014 SINDEPENDENCE BLVD 1532 S KEELER AVE 3714 W ROOSEVELT RD 1437 S TRUMBULL AVE 3859 W ROOSEVELT RD 1340 S KARLOV AVE 4025 W 15TH ST 1249 S KOSTNER AVE 3232 W FLOURNOY ST 3924 W ROOSEVELT RD 3842 W LEXINGTON ST 3555 W DOUGLAS BLVD 1516 S KENNETH AVE 1654 S DRAKE AVE 4312 W 14TH ST 3107 W LEXINGTON ST 1816 S PULASKI RD 1340 S INDEPENDENCE BLVD 1510 S KEELER AVE 3137 S KOMENSKY AVE 1409 S KENNETH AVE 1433 S PULASKI RD 1332 S INDEPENDENCE BLVD 1433 S PULASKI RD 1433 S INDEPENDENCE BLVD 1433 S PULASKI RD 1433 S KENDENDENCE BLVD 1433 S PULASKI RD 1433 S KENDENDENCE BLVD 1433 S PULASKI RD 1433 S LAWDALLA BVE 1409 S KENNETH AVE 1409 S KENNETH AVE 1409 S KENNETH AVE 1343 S KIBOURN AVE 1346 S KEELER AVE 4008 W TAYLOR ST 1303 S LAWNDALE AVE 1507 S LAWNDALE AVE 1437 S DRAKE AVE 4041 W 16TH ST 1610 S TRUMBULL AVE | Owned by City | RT-4 RM-5 RT-4 C1-2 RT-4 B3-2 RT-4 RT-4 RT-4 RT-4 RT-4 RT-4 RT-4 RT-4 | 24 WEST GARFIELD PARK 24 WEST GARFIELD PARK 24 WEST GARFIELD PARK 24 NORTH LAWNDALE 25 NORTH LAWNDALE 26 NORTH LAWNDALE 26 NORTH LAWNDALE 27 NORTH LAWNDALE 28 NORTH LAWNDALE 29 NORTH LAWNDALE 24 NORTH LAWNDALE 25 NORTH LAWNDALE 26 NORTH LAWNDALE 26 NORTH LAWNDALE 27 NORTH LAWNDALE 28 NORTH LAWNDALE 29 NORTH LAWNDALE 24 NORTH LAWNDALE 25 NORTH LAWNDALE 26 NORTH LAWNDALE 27 NORTH LAWNDALE 27 NORTH LAWNDALE 28 NORTH LAWNDALE 29 NORTH LAWNDALE 29 NORTH LAWNDALE 20 NORTH LAWNDALE 24 NORTH LAWNDALE 25 NORTH LAWNDALE 26 NORTH LAWNDALE 27 NORTH LAWNDALE 27 NORTH LAWNDALE 28 NORTH LAWNDALE 29 NORTH LAWNDALE 20 NORTH LAWNDALE 24 NORTH LAWNDALE 25 NORTH LAWNDALE 26 NORTH LAWNDALE 27 NORTH LAWNDALE | Unverified - Unverified - Partially Verified - Unverified - Unverified - Partially Verified - Unverified - Partially Verified - Partially Verified - Unverified - Partially Verified - | 10/4/1984 - 8/22/1977 - 4/3/1984 - 11/9/1973 - 9/19/1980 - 10/4/1976 - 1/28/1976 - 1/23/1975 - 10/30/1980 - 11/15/1978 - 9/1/1989 - 12/23/1987 - |
| 16-23-216-014-0000 16-15-412-029-0000 16-14-318-028-0000 16-12-318-028-0000 16-14-328-040-0000 16-22-217-011-0000 16-23-102-001-0000 16-22-13-017-00000 16-22-213-017-00000 16-22-200-023-0000 16-14-36-034-0000 16-14-36-034-0000 16-14-36-034-0000 16-13-308-027-0000 16-23-114-032-0000 16-23-114-032-0000 16-23-13-0000 16-23-13-00000 16-23-13-00000 16-23-13-00000 16-23-13-00000 16-23-13-00000 16-23-13-00000 16-23-13-00000 16-23-13-00000 16-23-13-00000 16-23-13-00000 16-23-13-00000 16-23-13-00000 16-23-13-000000 16-23-13-00000 16-23-13-00000 16-23-13-00000 16-23-13-00000 16-23-13-00000 16-23-13-00000 16-23-13-00000 16-23-13-00000 16-23-13-00000 16-23-13-000000 16-23-13-000000 16-23-13-000000000000000000000000000000000 | 1445 S ST LOUIS AVE 4031 W FIFTH AVE 914 SINDEPENDENCE BLVD 1532 S KEELER AVE 3714 W ROOSEVELT RD 1437 S TRUMBULL AVE 3859 W ROOSEVELT RD 1340 S KARLOV AVE 4025 W 16TH ST 1249 S KOSTNER AVE 3232 W FLOURNOY ST 3924 W ROOSEVELT RD 3842 W LEXINGTON ST 3555 W DOUGLAS BLVD 1516 S KENNETH AVE 1654 S DRAKE AVE 4312 W 14TH ST 3107 W LEXINGTON ST 1816 S PULASKI RD 1570 S WEELER AVE 3137 W DOUGLAS BLVD 1510 S KEELER AVE 3517 W DOUGLAS BLVD 1432 S PULASKI RD 1550 S TRUMBULL AVE 1337 S KOMENSKY AVE 1409 S KENNETH AVE 1534 S KILBOURN AVE 1534 S KILBOURN AVE 1534 S KEELER AVE 4008 W TAYLOR ST 1303 S LAWNDALE AVE 4353 W ROOSEVELT RD 1437 S DRAKE AVE 4401 W TAYLOR ST 1303 S LAWNDALE AVE 4353 W ROOSEVELT RD 1437 S DRAKE AVE 4401 W 16TH ST 1610 S TRUMBULL AVE 1337 S NOMENSKY AVE 4405 S TRUMBULL AVE 1335 S LAWNDALE AVE 4353 W ROOSEVELT RD 1437 S DRAKE AVE | Owned by City | RT-4 RM-5 RT-4 C1-2 RT-4 B3-2 RT-4 RT-4 RT-4 RT-4 RT-4 RT-4 RT-4 RT-4 | 24 WEST GARFIELD PARK 24 WEST GARFIELD PARK 24 NORTH LAWNDALE 25 RORTH LAWNDALE 26 NORTH LAWNDALE 26 NORTH LAWNDALE 27 NORTH LAWNDALE 28 NORTH LAWNDALE 29 NORTH LAWNDALE 24 NORTH LAWNDALE 24 NORTH LAWNDALE 25 NORTH LAWNDALE 26 NORTH LAWNDALE 26 NORTH LAWNDALE 26 NORTH LAWNDALE 27 NORTH LAWNDALE 28 NORTH LAWNDALE | Unverified - Unverified - Partially Verified - Unverified - Unverified - Unverified - Partially Verified - Unverified - Unverified - Unverified - Partially Verified - | 10/4/1984 - 8/22/1977 - 4/3/1984 - 11/9/1973 - 9/19/1980 - 10/4/1976 - 1/28/1976 - 1/23/1975 - 10/30/1980 - 11/15/1978 - 9/1/1989 - 12/23/1987 - |
| 16-23-216-014-0000 16-15-412-029-0000 16-14-318-028-0000 16-24-226-033-0000 16-14-328-040-0000 16-23-217-011-0000 16-23-102-001-0000 16-22-210-017-0000 16-22-210-017-0000 16-22-200-023-0000 16-14-306-027-0000 16-14-306-027-0000 16-23-214-032-0000 16-23-214-032-0000 16-23-214-032-0000 16-23-214-032-0000 16-23-110-032-0000 16-23-110-032-0000 16-23-110-032-0000 16-23-215-030-0000 16-23-215-030-0000 16-23-215-030-0000 16-23-215-030-0000 16-23-215-030-0000 16-23-215-030-0000 16-23-215-030-0000 16-23-215-030-0000 16-23-215-030-0000 16-23-215-030-0000 16-23-215-030-0000 16-23-215-030-0000 16-23-215-030-0000 16-23-110-030-0000 16-23-110-030-0000 16-23-110-030-0000 16-23-110-030-0000 16-23-110-030-0000 16-23-110-030-0000 16-23-110-030-0000 16-23-215-030-0000 16-23-215-030-0000 16-23-215-030-0000 16-23-215-030-0000 16-23-215-030-0000 16-23-215-030-0000 16-23-215-030-0000 16-23-215-030-0000 16-23-215-030-0000 16-23-215-030-0000 16-23-215-030-0000 16-23-215-030-0000 16-23-215-030-0000 16-23-215-030-0000 16-23-215-030-0000 16-23-215-030-0000 16-23-215-030-0000 16-23-215-030-0000 16-23-215-030-0000 16-23-215-030-0000 16-23-215-030-0000 16-23-215-030-0000 16-23-215-030-0000 16-23-215-030-0000 16-23-215-030-0000 | 1445 S ST LOUIS AVE 4031 W FIFTH AVE 914 SINDEPENDENCE BLVD 1532 S KEELER AVE 3714 W ROOSEVELT RD 1340 S KARLOV AVE 4025 W 16TH ST 1249 S KOSTNER AVE 3232 W FLOURNOY ST 3924 W ROOSEVELT RD 3842 W LEXINGTON ST 3924 W ROOSEVELT RD 3842 W LEXINGTON ST 3555 W DOUGLAS BLVD 1516 S KENNETH AVE 1654 S DRAKE AVE 4312 W 14TH ST 3107 W LEXINGTON ST 1816 S PULASKI RD 1340 S INDEPENDENCE BLVD 1510 S KEELER AVE 3517 W DOUGLAS BLVD 1332 S INDEPENDENCE BLVD 1332 S INDEPENDENCE BLVD 1332 S INDEPENDENCE BLVD 1335 S TRUMBULL AVE 1337 S KOMENSKY AVE 1409 S KENNETH AVE 1534 S KILBOURN AVE 1346 S KEELER AVE 4008 W TAYLOR ST 1303 S LAWNDALE AVE 4353 W ROOSEVELT RD 1437 S DRAKE AVE 4041 W 16TH ST 1610 S TRUMBULL AVE 1337 S DRAKE AVE 4041 W 16TH ST 1610 S TRUMBULL AVE 1330 S DRAKE AVE 4041 W 16TH ST 1610 S TRUMBULL AVE 3201 W FLOURNOY ST 1308 S PULASKI RD | Owned by City | RT-4 RM-5 RT-4 C1-2 RT-4 B3-2 RT-4 RT-4 RT-4 RT-4 RT-4 RT-4 RT-4 RT-4 | 24 WEST GARFIELD PARK 24 WEST GARFIELD PARK 24 NORTH LAWNDALE 25 NORTH LAWNDALE 26 NORTH LAWNDALE 27 NORTH LAWNDALE 28 NORTH LAWNDALE 29 NORTH LAWNDALE 24 NORTH LAWNDALE 25 NORTH LAWNDALE 26 NORTH LAWNDALE 27 NORTH LAWNDALE 28 NORTH LAWNDALE 28 NORTH LAWNDALE 29 NORTH LAWNDALE 24 NORTH LAWNDALE 25 NORTH LAWNDALE 26 NORTH LAWNDALE 27 NORTH LAWNDALE 28 NORTH LAWNDALE 29 NORTH LAWNDALE 29 NORTH LAWNDALE 20 NORTH LAWNDALE 20 NORTH LAWNDALE 21 NORTH LAWNDALE 22 NORTH LAWNDALE 24 NORTH LAWNDALE 25 NORTH LAWNDALE 26 NORTH LAWNDALE 27 NORTH LAWNDALE 28 NORTH LAWNDALE 29 NORTH LAWNDALE 20 NORTH LAWNDALE 20 NORTH LAWNDALE 21 NORTH LAWNDALE 24 NORTH LAWNDALE 25 NORTH LAWNDALE 26 NORTH LAWNDALE 27 NORTH LAWNDALE 27 NORTH LAWNDALE 28 NORTH LAWNDALE 29 NORTH LAWNDALE 29 NORTH LAWNDALE 20 NORTH LAWNDALE 20 NORTH LAWNDALE 21 NORTH LAWNDALE 24 NORTH LAWNDALE 25 NORTH LAWNDALE 26 NORTH LAWNDALE 27 NORTH LAWNDALE 27 NORTH LAWNDALE 28 NORTH LAWNDALE 29 NORTH LAWNDALE 29 NORTH LAWNDALE 20 NORTH LAWNDALE 20 NORTH LAWNDALE 20 NORTH LAWNDALE 21 NORTH LAWNDALE 24 NORTH LAWNDALE 25 NORTH LAWNDALE 26 NORTH LAWNDALE 27 NORTH LAWNDALE 26 NORTH LAWNDALE 27 NORTH LAWNDALE 27 NORTH LAWNDALE 27 NORTH LAWNDALE 28 N | Unverified - Unverified - Partially Verified - Unverified - Unverified - Unverified - Partially Verified - Unverified - Unverified - Unverified - Unverified - Unverified - Partially Verified - | 10/4/1984 - 8/22/1977 - 4/3/1984 - 11/9/1973 - 9/19/1980 - 10/4/1976 - 1/28/1976 - 1/23/1975 - 10/30/1980 - 11/15/1978 - 9/11/1989 - 12/23/1987 - 10/30/1980 - |
| 16-23-216-014-0000 16-15-412-029-0000 16-14-318-028-0000 16-12-318-028-0000 16-14-328-040-0000 16-22-217-011-0000 16-23-102-001-0000 16-22-13-017-00000 16-22-213-017-00000 16-22-200-023-0000 16-14-36-034-0000 16-14-36-034-0000 16-14-36-034-0000 16-13-308-027-0000 16-23-114-032-0000 16-23-114-032-0000 16-23-13-0000 16-23-13-00000 16-23-13-00000 16-23-13-00000 16-23-13-00000 16-23-13-00000 16-23-13-00000 16-23-13-00000 16-23-13-00000 16-23-13-00000 16-23-13-00000 16-23-13-00000 16-23-13-00000 16-23-13-000000 16-23-13-00000 16-23-13-00000 16-23-13-00000 16-23-13-00000 16-23-13-00000 16-23-13-00000 16-23-13-00000 16-23-13-00000 16-23-13-00000 16-23-13-000000 16-23-13-000000 16-23-13-000000000000000000000000000000000 | 1445 S ST LOUIS AVE 4031 W FIFTH AVE 914 SINDEPENDENCE BLVD 1532 S KEELER AVE 3714 W ROOSEVELT RD 1437 S TRUMBULL AVE 3859 W ROOSEVELT RD 1340 S KARLOV AVE 4025 W 16TH ST 1249 S KOSTNER AVE 3232 W FLOURNOY ST 3924 W ROOSEVELT RD 3842 W LEXINGTON ST 3555 W DOUGLAS BLVD 1516 S KENNETH AVE 1654 S DRAKE AVE 4312 W 14TH ST 3107 W LEXINGTON ST 1816 S PULASKI RD 1570 S WEELER AVE 3137 W DOUGLAS BLVD 1510 S KEELER AVE 3517 W DOUGLAS BLVD 1432 S PULASKI RD 1550 S TRUMBULL AVE 1337 S KOMENSKY AVE 1409 S KENNETH AVE 1534 S KILBOURN AVE 1534 S KILBOURN AVE 1534 S KEELER AVE 4008 W TAYLOR ST 1303 S LAWNDALE AVE 4353 W ROOSEVELT RD 1437 S DRAKE AVE 4401 W TAYLOR ST 1303 S LAWNDALE AVE 4353 W ROOSEVELT RD 1437 S DRAKE AVE 4401 W 16TH ST 1610 S TRUMBULL AVE 1337 S NOMENSKY AVE 4405 S TRUMBULL AVE 1335 S LAWNDALE AVE 4353 W ROOSEVELT RD 1437 S DRAKE AVE | Owned by City | RT-4 RM-5 RT-4 C1-2 RT-4 B3-2 RT-4 RT-4 RT-4 RT-4 RT-4 RT-4 RT-4 RT-4 | 24 WEST GARFIELD PARK 24 WEST GARFIELD PARK 24 NORTH LAWNDALE 25 RORTH LAWNDALE 26 NORTH LAWNDALE 26 NORTH LAWNDALE 27 NORTH LAWNDALE 28 NORTH LAWNDALE 29 NORTH LAWNDALE 24 NORTH LAWNDALE 24 NORTH LAWNDALE 25 NORTH LAWNDALE 26 NORTH LAWNDALE 26 NORTH LAWNDALE 26 NORTH LAWNDALE 27 NORTH LAWNDALE 28 NORTH LAWNDALE | Unverified - Unverified - Partially Verified - Unverified - Unverified - Unverified - Partially Verified - Unverified - Unverified - Unverified - Partially Verified - | 10/4/1984 - 8/22/1977 - 4/3/1984 - 11/9/1973 - 9/19/1980 - 10/4/1976 - 1/28/1976 - 1/23/1975 - 10/30/1980 - 11/15/1978 - 9/1/1989 - 12/23/1987 - |

| 16-22-229-043-0000 16-22-224-033-0000 | | | | | | |
|------------------------------------------------------------------------------------------------------------------------------------------------------------------------------------------------------------------------------------------------------------------------------------------------------------------------------------------------------------------------------------------------------------------------------------------------------------------------------------------------------------------------------------------------------------------------------------------------------------------------------------------------------------------------------------------------------------------------------------------------------------------------------------------------------------------------------------------------------------------------------------------------------------------------------------------------------------------------------------------------------------------------------------------------------------------------------------------------------------------------------------------------------------------------------------------------------------------|-----------------------------------------------------------------------------------------------------------------------------------------------------------------------------------------------------------------------------------------------------------------------------------------------------------------------------------------------------------------------------------------------------------------------------------------------------------------------------------------------------------------------------------------------------------------------------------------------------------------------------------------------------------------------------------------------------------------------------------------------------------------------------------------------------------------------------------------------------------------------------------------------------------------------------------------------------------------------------------------------------------------------------------------------------------------------------------------------------------------------------------------------------------------------------------------------------------------------------|-----------------------------------------------------------------------------------------------------------------------------------------------------------------------------------------------------------------------------------------------------------------------------------------------------------------------------------------------------------------------------------------------------------------------------------------------------------------------------------------------------------------------------------------------------------------------------------------------------------------------------------------------------------------------------------------------------------------------------------------------------------------------------------------------------------------------------------------------------------------------------------------------------------------------------------------------------------------------------------------------------------------------------------|------------------------------------------------------------------------------------------------------------------------------------------------------------------------------------------------------|--------------------------------------------------------------------------------------------------------------------------------------------------------------------------------------------------------------------------------------------------------------------------------------------------------------------------------------------------------------------------------------------------------------------------------------------------------------------------------------------------------------------------------------------------------------------------------------------------------------------------------------------------------------------------------------------------------------------------------------------------------------------------------------------------------------------------------------------------------------------------------------------------------------------------------------------------------------------------------------------------------------------------------------------------------------------------------------------------------------------------------------------------------------------------------------------------------------------------------------------------------------------------------------------------------------------------------------------------------------------------------------------------------------------------------------------------------------------------------------------------------------------------------------------------------------------------------------------------------------------------------------------------------------------------------------------------------------------------------------------------------------------------------------------------------------------------------------------------------------------------------------------------------------------------------------------------------------------------------------------------------------------------------------------------------------------------------------------------------------------------------|-------------------------------------------------------------------------------------------------------------------------------------------------------------------------------------------------------------------------------------------------------------------------------------------------------------------------------------------------------------------------------------------------------------------------------------------------------------------------------------------------------------------------------------------------------------------------------------------------------------------------------------------------------------------------------------------------------------------------------------------------------------------------------------------------------------------------------------------------------------------------------------------------------------------------------------------------------------------------------------------------------------------------------------------------------------------------------------------------------------------------------------------------------------------------------------------------------------------------------------------------------------------------------------------------------------------------------------------------------------------------------------------------------------------------------------------------------------------------------------------------------------------------------------------------------------------------------------------------------------------------------------------------------------------------------------------------------------------------------------------------------------------------------------------------------------------------------------------------------------------------------------------------------------------------------------------------------------------------------------------------------------------------------|----------------------------------------------------------------------------------------------------------------------------------------------------------------|
| | 4048 W 16TH ST | Owned by City - | B3-2 | 24 NORTH LAWNDALE | Unverified - | 8/22/1977 - |
| 16-14-302-033-0000 | 1546 S KILDARE AVE 3818 W FLOURNOY ST | Owned by City - Owned by City - | RT-4 RT-4 | 24 NORTH LAWNDALE 24 WEST GARFIELD PARK | Partially Verified Partially Verified | 3/9/1982 - |
| 16-22-223-025-0000 | 1522 S KOLIN AVE | Owned by City - | RT-4 | 24 NORTH LAWNDALE | Partially Verified | 9/25/1969 - |
| 16-13-312-043-0000 | 3102 W ARTHINGTON ST | Owned by City - | RT-4 | 24 EAST GARFIELD PARK | Partially Verified | 3/24/1982 - |
| 16-23-114-002-0000 | 3945 W 14TH ST | Owned by City - | RT-4 | 24 NORTH LAWNDALE | Unverified - | |
| 16-23-128-016-0000 | 1545 S LAWNDALE AVE | Owned by City - | RT-4 | 24 NORTH LAWNDALE | Unverified - | - |
| 16-14-317-041-0000 | 3905 W ARTHINGTON ST | Owned by City - | RT-4 | 24 WEST GARFIELD PARK | Partially Verified | 5/27/1981 - |
| 16-23-217-022-0000 | 1438 S HOMAN AVE | Owned by City - | RT-4 | 24 NORTH LAWNDALE | Partially Verified - | - |
| 16-14-401-043-0000 | 611 S ST LOUIS AVE | Owned by City - | M1-3 | 24 EAST GARFIELD PARK | Partially Verified | 12/14/1998 - |
| 16-23-120-027-0000 | 1446 S MILLARD AVE | Owned by City - | RT-4 | 24 NORTH LAWNDALE | Partially Verified | 1/29/1975 - |
| 16-22-202-046-0000 | 4255 W ROOSEVELT RD | Owned by City - | C1-2 | 24 NORTH LAWNDALE | Partially Verified | 8/22/1977 - |
| 16-23-214-025-0000 | 1438 S DRAKE AVE | Owned by City - | RT-4 | 24 NORTH LAWNDALE | Partially Verified - | - |
| 16-23-223-002-0000 | 1503 S DRAKE AVE | Owned by City - | RT-4 | 24 NORTH LAWNDALE | Partially Verified - | |
| 16-22-219-034-0000 | 1444 S KEDVALE AVE | Owned by City - | RT-4 | 24 NORTH LAWNDALE | Partially Verified | 10/22/1974 - |
| 16-15-312-026-0000 | 4738 W FIFTH AVE | Owned by City - | M1-2 RT-4 | 24 AUSTIN | Unverified - | 1/6/1989 - |
| 16-23-118-012-0000 16-23-303-031-0000 | 1459 S HAMLIN AVE 1618 S HAMLIN AVE | Owned by City - Owned by City - | RT-4 | 24 NORTH LAWNDALE 24 NORTH LAWNDALE | Partially Verified Unverified - | 1/0/1989 - |
| 16-23-305-031-0000 | 1649 S RIDGEWAY AVE | Owned by City - | RT-4 | 24 NORTH LAWNDALE | Unverified - | - |
| 16-15-412-009-0000 | 4037 W FIFTH AVE | Owned by City - | RT-4 | 24 WEST GARFIELD PARK | Unverified - | _ |
| 16-23-128-032-0000 | 3658 W 16TH ST | Owned by City - | B3-2 | 24 NORTH LAWNDALE | Partially Verified - | _ |
| 16-14-422-021-0000 | 3518 W GRENSHAW ST | Owned by City - | RT-4 | 24 NORTH LAWNDALE | Partially Verified | 9/10/1976 - |
| 16-22-405-025-0000 | 1653 S KEDVALE AVE | Owned by City - | RS-3 | 24 NORTH LAWNDALE | Unverified - | - |
| 16-22-202-041-0000 | 1250 S TRIPP AVE | Owned by City - | RT-4 | 24 NORTH LAWNDALE | Unverified - | - |
| 16-22-413-026-0000 | 1808 S PULASKI RD | Owned by City - | C1-2 | 24 NORTH LAWNDALE | Unverified - | - |
| 16-22-209-036-0000 | 4306 W 14TH ST | Owned by City - | RT-4 | 24 NORTH LAWNDALE | Partially Verified | 1/6/1983 - |
| 16-22-211-046-0000 | 1357 S TRIPP AVE | Owned by City - | RT-4 | 24 NORTH LAWNDALE | Partially Verified | 1/12/1976 - |
| 16-23-216-015-0000 | 1447 S ST LOUIS AVE | Owned by City - | RT-4 | 24 NORTH LAWNDALE | Partially Verified - | - |
| 16-15-312-033-0000 | 4712 W FIFTH AVE | Owned by City - | M1-2 | 24 AUSTIN | Unverified - | = |
| 16-13-316-014-0000 | 3137 W ARTHINGTON ST | Owned by City - | RT-4 | 24 EAST GARFIELD PARK | Partially Verified | 5/21/1975 - |
| 16-22-406-029-0000 | 1628 S KOMENSKY AVE | Owned by City - | RS-3 | 24 NORTH LAWNDALE | Partially Verified | 10/30/1980 - |
| 16-15-410-002-0000 | 4157 W FIFTH AVE | Owned by City - | RT-4 | 24 WEST GARFIELD PARK | Partially Verified | 6/11/1980 - |
| 16-22-110-034-0000 | 1430 S KOSTNER AVE | Owned by City - | RT-4 | 24 NORTH LAWNDALE | Partially Verified | 10/7/1988 - |
| 16-23-110-030-0000 | 1334 S INDEPENDENCE BLVD | Owned by City - | RT-4 | 24 NORTH LAWNDALE | Partially Verified | 9/7/1989 - |
| 16-14-400-012-0000 | 3536 W FLOURNOY ST | Owned by City - | RT-4 | 24 EAST GARFIELD PARK | Unverified - | - |
| 16-23-403-019-0000 16-22-215-014-0000 | 1653 S TRUMBULL AVE 1345 S KOMENSKY AVE | Owned by City - | RT-4 RT-4 | 24 NORTH LAWNDALE 24 NORTH LAWNDALE | Partially Verified - | 12/16/1974 - |
| 16-23-214-024-0000 | 1434 S DRAKE AVE | Owned by City - Owned by City - | RT-4 | 24 NORTH LAWNDALE | Partially Verified Partially Verified - | 12/10/15/4 |
| 16-14-408-002-0000 | 3553 W LEXINGTON ST | Owned by City - | RT-4 | 24 EAST GARFIELD PARK | Partially Verified | 12/28/1979 - |
| 16-23-105-012-0000 | 1227 S LAWNDALE AVE | Owned by City - | RT-4 | 24 NORTH LAWNDALE | Partially Verified | 2/28/1978 - |
| 16-15-327-019-0000 | 4448 W GRENSHAW ST | Owned by City - | M2-2 | 24 NORTH LAWNDALE | Partially Verified | 5/9/1978 - |
| 16-23-215-004-0000 | 3513 W DOUGLAS BLVD | Owned by City - | RT-4 | 24 NORTH LAWNDALE | Unverified - | 3,3,13.0 |
| 16-23-303-033-0000 | 1626 S HAMLIN AVE | Owned by City - | RT-4 | 24 NORTH LAWNDALE | Unverified - | - |
| 16-13-312-017-0000 | 3125 W POLK ST | Owned by City - | RT-4 | 24 EAST GARFIELD PARK | Unverified - | _ |
| 16-15-413-030-0000 | 4036 W POLK ST | Owned by City - | RS-3 | 24 WEST GARFIELD PARK | Partially Verified | 5/16/1973 - |
| 16-23-100-007-0000 | 3940 W ROOSEVELT RD | Owned by City - | C1-2 | 24 NORTH LAWNDALE | Partially Verified | 1/26/1981 - |
| 16-22-202-047-0000 | 2141 S KILDARE AVE | Owned by City - | RS-3 | 24 NORTH LAWNDALE | Partially Verified | 9/20/1973 - |
| 16-23-126-022-0000 | 1522 S RIDGEWAY AVE | Owned by City - | RT-4 | 24 NORTH LAWNDALE | Partially Verified | 4/13/1976 - |
| 16-15-316-007-0000 | 749 S KOLMAR AVE | Owned by City - | RS-3 | 24 WEST GARFIELD PARK | Unverified - | - |
| 16-23-214-031-0000 | 3551 W DOUGLAS BLVD | Owned by City - | RT-4 | 24 NORTH LAWNDALE | Unverified - | = |
| 16-15-417-022-0000 | 4105 W ARTHINGTON ST | Owned by City - | RS-3 | 24 WEST GARFIELD PARK | Partially Verified | 10/22/1979 - |
| 16-13-325-027-0000 | 1122 S ALBANY AVE | Owned by City - | RT-4 | 24 NORTH LAWNDALE | Partially Verified | 12/27/1978 - |
| 16-13-320-006-0000 | 3126 W FILLMORE ST | Owned by City - | M1-2 | 24 NORTH LAWNDALE | Partially Verified | 6/11/1980 - |
| 16-23-105-010-0000 16-23-114-006-0000 | 1219 S LAWNDALE AVE 3935 W 14TH ST | Owned by City - | RT-4 RT-4 | 24 NORTH LAWNDALE 24 NORTH LAWNDALE | Partially Verified | 12/19/1975 - |
| 16-23-114-006-0000 | 1544 S KILDARE AVE | Owned by City - Owned by City - | RT-4 | 24 NORTH LAWNDALE | Partially Verified Partially Verified | 11/9/1973 - 12/28/1979 - |
| 16-23-110-037-0000 | 1338 S INDEPENDENCE BLVD | Owned by City - | RT-4 | 24 NORTH LAWNDALE | Partially Verified | 9/7/1989 - |
| 16-23-122-031-0000 | 1536 S HARDING AVE | Owned by City - | RT-4 | 24 NORTH LAWNDALE | Partially Verified | 9/29/1987 - |
| 16-23-224-037-0000 | 1542 S TRUMBULL AVE | Owned by City - | RT-4 | 24 NORTH LAWNDALE | Partially Verified - | 3/23/1367 |
| | | | M1-2 | 24 NORTH LAWNDALE | Partially Verified | 8/31/1986 - |
| | 3122 W FILLMORE ST | Owned by City - | | | | |
| 16-13-320-007-0000 | 3122 W FILLMORE ST 1245 S MILLARD AVE | | RT-4 | 24 NORTH LAWNDALE | Unverified - | _ |
| | 3122 W FILLMORE ST 1245 S MILLARD AVE 4042 W POLK ST | Owned by City - | RT-4 RS-3 | 24 NORTH LAWNDALE 24 WEST GARFIELD PARK | | 10/16/1970 - |
| 16-13-320-007-0000 16-23-106-020-0000 | 1245 S MILLARD AVE | | | | Unverified - Partially Verified - Partially Verified - | 10/16/1970 - - |
| 16-13-320-007-0000 16-23-106-020-0000 16-15-413-028-0000 | 1245 S MILLARD AVE 4042 W POLK ST | Owned by City - Owned by City - | RS-3 | 24 WEST GARFIELD PARK | Partially Verified | 10/16/1970 - - - |
| 16-13-320-007-0000 16-23-106-020-0000 16-15-413-028-0000 16-23-306-008-0000 | 1245 S MILLARD AVE 4042 W POLK ST 1623 S LAWNDALE AVE | Owned by City - Owned by City - Owned by City - | RS-3 RT-4 | 24 WEST GARFIELD PARK 24 NORTH LAWNDALE | Partially Verified Partially Verified - | 10/16/1970 - - - - |
| 16-13-320-007-0000 16-23-106-020-0000 16-15-413-028-0000 16-23-306-008-0000 16-23-217-005-0000 | 1245 S MILLARD AVE 4042 W POLK ST 1623 S LAWNDALE AVE 1421 S TRUMBULL AVE | Owned by City - Owned by City - Owned by City - Owned by City - | RS-3 RT-4 RT-4 | 24 WEST GARFIELD PARK 24 NORTH LAWNDALE 24 NORTH LAWNDALE | Partially Verified Partially Verified - Unverified - | 10/16/1970 - - - - 2/8/1982 - |
| 16-13-320-007-0000 16-23-106-020-0000 16-15-413-028-0000 16-23-306-008-0000 16-23-217-005-0000 16-23-306-015-0000 | 1245 S MILLARD AVE 4042 W POLK ST 1623 S LAWNDALE AVE 1421 S TRUMBULL AVE 1649 S LAWNDALE AVE 133 S CENTRAL PARK AVE 1601 S RIDGEWAY AVE | Owned by City - | RS-3 RT-4 RT-4 RT-4 | 24 WEST GARFIELD PARK 24 NORTH LAWNDALE 24 NORTH LAWNDALE 24 NORTH LAWNDALE | Partially Verified Partially Verified Unverified Partially Verified | - - - |
| 16-13-320-007-0000 16-23-106-020-0000 16-13-413-028-0000 16-23-306-008-0000 16-23-306-015-0000 16-14-404-005-0000 16-13-305-041-0000 16-23-305-041-0000 | 1245 S MILLARD AVE 4042 W POLK ST 1623 S LAWNDALE AVE 1421 S TRUMBULL AVE 1649 S LAWNDALE AVE 713 S CENTRAL PARK AVE 1601 S RIOSEWAY AVE 3155 W OGDEN AVE | Owned by City | RS-3 RT-4 RT-4 RT-4 RT-4 B3-2 B3-2 | 24 WEST GARFIELD PARK 24 NORTH LAWNDALE 24 NORTH LAWNDALE 24 NORTH LAWNDALE 24 EAST GARFIELD PARK 24 NORTH LAWNDALE 24 NORTH LAWNDALE 24 NORTH LAWNDALE | Partially Verified Partially Verified Unverified Partially Verified Partially Verified Unverified Partially Verified Partially Verified | - - - |
| 16-13-320-007-0000 16-23-106-020-0000 16-13-413-028-0000 16-23-306-008-0000 16-23-306-015-0000 16-23-306-015-0000 16-14-404-005-0000 16-23-305-041-0000 16-23-305-041-0000 16-23-400-063-0000 | 1245 S MILLARD AVE 4042 W POLK ST 1623 S LAWNDALE AVE 1421 S TRUMBULL AVE 1649 S LAWNDALE AVE 713 S CENTRAL PARK AVE 1601 S RIDGEWAY AVE 3155 W OGDEN AVE 1648 S DRAKE AVE | Owned by City - | RS-3 RT-4 RT-4 RT-4 RT-4 B3-2 B3-2 RT-4 | 24 WEST GARFIELD PARK 24 NORTH LAWNDALE 24 NORTH LAWNDALE 24 NORTH LAWNDALE 24 EAST GARFIELD PARK 24 NORTH LAWNDALE 24 NORTH LAWNDALE 24 NORTH LAWNDALE 24 NORTH LAWNDALE | Partially Verified Partially Verified Unverified Partially Verified Partially Verified Unverified Partially Verified Partially Verified Partially Verified | - - - |
| 16-13-320-007-0000 16-23-106-020-0000 16-15-413-028-0000 16-23-306-008-0000 16-23-306-015-0000 16-23-306-015-0000 16-23-305-041-0000 16-23-305-041-0000 16-23-400-063-0000 16-15-416-022-0000 | 1245 S MILLARD AVE 4042 W POLK ST 1623 S LAWNDALE AVE 1421 S TRUMBULL AVE 1649 S LAWNDALE AVE 133 S CENTRAL PARK AVE 1601 S RIDGEWAY AVE 3155 W OGDEN AVE 1648 S DRAKE AVE 4228 W TAYLOR ST | Owned by City - | RS-3 RT-4 RT-4 RT-4 RT-4 B3-2 B3-2 RT-4 M1-2 | 24 WEST GARFIELD PARK 24 NORTH LAWNDALE 24 NORTH LAWNDALE 24 NORTH LAWNDALE 24 EAST GARFIELD PARK 24 NORTH LAWNDALE 24 NORTH LAWNDALE 24 NORTH LAWNDALE 24 NORTH LAWNDALE 24 WEST GARFIELD PARK | Partially Verified Partially Verified Unverified Partially Verified Partially Verified Unverified Partially Verified Partially Verified Unverified Unverified Unverified | - - - |
| 16-13-320-007-0000 16-23-106-020-0000 16-13-413-028-0000 16-23-306-008-0000 16-23-306-015-0000 16-14-04-005-0000 16-13-305-041-0000 16-23-305-041-0000 16-23-400-063-0000 16-15-416-022-0000 16-13-305-032-0000 | 1245 S MILLARD AVE 4042 W POLK ST 1623 S LAWNDALE AVE 1421 S TRUMBULL AVE 1649 S LAWNDALE AVE 713 S CENTRAL PARK AVE 1601 S RIDGEWAY AVE 3155 W OGDEN AVE 1648 S DRAKE AVE 4228 W TAYLOR ST 1634 S LAWNDALE AVE | Owned by City - | RS-3 RT-4 RT-4 RT-4 RT-4 B3-2 B3-2 RT-4 M1-2 RT-4 | 24 WEST GARFIELD PARK 24 NORTH LAWNDALE 24 NORTH LAWNDALE 24 NORTH LAWNDALE 24 EAST GARFIELD PARK 24 NORTH LAWNDALE 24 NORTH LAWNDALE 24 NORTH LAWNDALE 24 WEST GARFIELD PARK 24 WEST GARFIELD PARK 24 NORTH LAWNDALE | Partially Verified Partially Verified Unverified - Partially Verified Unverified - Partially Verified Partially Verified - Partially Verified - Unverified - Unverified - Unverified - Unverified - | 2/8/1982 - - - - - - |
| 16-13-320-007-0000 16-23-106-020-0000 16-13-413-028-0000 16-23-306-008-0000 16-23-306-015-0000 16-14-404-005-0000 16-23-305-041-0000 16-23-305-041-0000 16-23-400-063-0000 16-15-416-022-0000 16-13-427-036-0000 16-13-427-036-0000 | 1245 S MILLARD AVE 4042 W POLK ST 1623 S LAWNDALE AVE 1421 S TRUMBULL AVE 1649 S LAWNDALE AVE 713 S CENTRAL PARK AVE 1601 S RIDGEWAY AVE 3155 W OGDEN AVE 1648 S DRAKE AVE 4228 W TAYLOR ST 1634 S LAWNDALE AVE 4114 W ROOSEVELT RD | Owned by City - | RS-3 RT-4 RT-4 RT-4 RT-4 B3-2 B3-2 RT-4 M1-2 RT-4 C1-2 | 24 WEST GARFIELD PARK 24 NORTH LAWNDALE 24 NORTH LAWNDALE 24 NORTH LAWNDALE 24 EAST GARFIELD PARK 24 NORTH LAWNDALE 24 NORTH LAWNDALE 24 NORTH LAWNDALE 24 WEST GARFIELD PARK 24 NORTH LAWNDALE 24 NORTH LAWNDALE 24 NORTH LAWNDALE 24 NORTH LAWNDALE | Partially Verified Partially Verified Unverified Partially Verified Partially Verified Unverified Partially Verified Partially Verified Unverified Unverified Unverified Partially Verified Partially Verified Partially Verified | 2/8/1982 - - - - - - - - - - - - - - - - - - - |
| 16-13-320-007-0000 16-23-106-020-0000 16-13-413-028-0000 16-23-306-008-0000 16-23-306-015-0000 16-23-306-015-0000 16-23-305-041-0000 16-24-301-003-0000 16-24-301-003-0000 16-23-305-032-0000 16-15-416-022-0000 16-15-427-036-0000 16-12-427-036-0000 | 1245 S MILLARD AVE 4042 W POLK ST 1623 S LAWNDALE AVE 1421 S TRUMBULL AVE 1649 S LAWNDALE AVE 135 S CENTRAL PARK AVE 1601 S RIDGEWAY AVE 3155 W OGDEN AVE 1648 S DRAKE AVE 4228 W TAYLOR ST 1634 S LAWNDALE AVE 4114 W ROOSEVELT RD 1353 S KOMENSKY AVE | Owned by City - | RS-3 RT-4 RT-4 RT-4 RT-4 B3-2 B3-2 RT-4 M1-2 RT-4 C1-2 RT-4 | 24 WEST GARFIELD PARK 24 NORTH LAWNDALE 24 NORTH LAWNDALE 24 NORTH LAWNDALE 24 EAST GARFIELD PARK 24 NORTH LAWNDALE 24 NORTH LAWNDALE 24 NORTH LAWNDALE 24 WEST GARFIELD PARK 24 NORTH LAWNDALE 24 WEST GARFIELD PARK 24 NORTH LAWNDALE 24 NORTH LAWNDALE 24 NORTH LAWNDALE | Partially Verified Partially Verified Unverified Partially Verified Partially Verified Unverified Partially Verified Partially Verified Unverified Unverified Unverified Unverified Partially Verified Partially Verified Partially Verified Partially Verified | 2/8/1982 - - - - - - |
| 16-13-320-007-0000 16-23-106-020-0000 16-13-413-028-0000 16-23-306-008-0000 16-23-306-015-0000 16-13-306-015-0000 16-14-404-005-0000 16-23-305-041-0000 16-23-305-041-0000 16-23-400-063-0000 16-15-416-022-0000 16-15-427-036-0000 16-15-427-036-0000 16-22-215-018-00000 16-22-215-018-00000 | 1245 S MILLARD AVE 4042 W POLK ST 1623 S LAWNDALE AVE 1421 S TRUMBULL AVE 1649 S LAWNDALE AVE 1313 S CENTRAL PARK AVE 1601 S RIDGEWAY AVE 3155 W OGDEN AVE 1648 S DRAKE AVE 4228 W TAYLOR ST 1634 S LAWNDALE AVE 4114 W ROOSEVELT RD 1333 S KOMENSKY AVE 1603 S CENTRAL PARK AVE | Owned by City - | RS-3 RT-4 RT-4 RT-4 B3-2 B3-2 RT-4 M1-2 RT-4 C1-2 RT-4 B3-2 | 24 WEST GARFIELD PARK 24 NORTH LAWNDALE 24 NORTH LAWNDALE 24 NORTH LAWNDALE 24 EAST GARFIELD PARK 24 NORTH LAWNDALE 24 NORTH LAWNDALE 24 NORTH LAWNDALE 24 WEST GARFIELD PARK 24 NORTH LAWNDALE | Partially Verified Partially Verified Unverified - Partially Verified Unverified - Partially Verified - Partially Verified - Unverified - Unverified - Unverified - Partially Verified Partially Verified Partially Verified Unverified | 2/8/1982 - - - - - - - - - - - - - - - - - - - |
| 16-13-320-007-0000 16-23-106-020-0000 16-23-306-008-0000 16-23-306-008-0000 16-23-306-015-0000 16-23-306-015-0000 16-23-305-041-0000 16-23-305-041-0000 16-23-305-031-0000 16-23-305-032-0000 16-15-416-022-0000 16-23-305-032-0000 16-15-427-036-0000 16-23-400-001-0000 16-23-400-001-0000 | 1245 S MILLARD AVE 4042 W POLK ST 1623 S LAWNDALE AVE 1421 S TRUMBULL AVE 1649 S LAWNDALE AVE 713 S CENTRAL PARK AVE 1601 S RIOGEWAY AVE 3155 W OGDEN AVE 1648 S DRAKE AVE 4228 W TAYLOR ST 1634 S LAWNDALE AVE 4114 W ROOSEVELT RD 1353 S KOMENSKY AVE 1603 S CENTRAL PARK AVE 4035 W FIFTH AVE | Owned by City - | RS-3 RT-4 RT-4 RT-4 B3-2 B3-2 RT-4 M1-2 RT-4 C1-2 RT-4 B3-2 RT-4 | 24 WEST GARFIELD PARK 24 NORTH LAWNDALE 24 NORTH LAWNDALE 24 NORTH LAWNDALE 24 RORTH LAWNDALE 24 NORTH LAWNDALE 24 NORTH LAWNDALE 24 NORTH LAWNDALE 24 WEST GARFIELD PARK 24 NORTH LAWNDALE 24 WEST GARFIELD PARK | Partially Verified Partially Verified Unverified Partially Verified Partially Verified Unverified Partially Verified Partially Verified Unverified Unverified Partially Verified Partially Verified Unverified Unverified Unverified Unverified Unverified Unverified Unverified | 2/8/1982 - - - - - - 2/18/1986 - 6/8/1987 - |
| 16-13-320-007-0000 16-23-106-020-0000 16-13-413-028-0000 16-23-306-008-0000 16-23-306-015-0000 16-13-306-015-0000 16-14-404-005-0000 16-23-305-041-0000 16-23-305-041-0000 16-23-400-063-0000 16-15-416-022-0000 16-15-427-036-0000 16-15-427-036-0000 16-22-215-018-00000 16-22-215-018-00000 | 1245 S MILLARD AVE 4042 W POLK ST 1623 S LAWNDALE AVE 1421 S TRUMBULL AVE 1649 S LAWNDALE AVE 1313 S CENTRAL PARK AVE 1601 S RIDGEWAY AVE 3155 W OGDEN AVE 1648 S DRAKE AVE 4228 W TAYLOR ST 1634 S LAWNDALE AVE 4114 W ROOSEVELT RD 1333 S KOMENSKY AVE 1603 S CENTRAL PARK AVE | Owned by City - | RS-3 RT-4 RT-4 RT-4 B3-2 B3-2 RT-4 M1-2 RT-4 C1-2 RT-4 B3-2 RT-4 RT-4 | 24 WEST GARFIELD PARK 24 NORTH LAWNDALE 24 NORTH LAWNDALE 24 NORTH LAWNDALE 24 EAST GARFIELD PARK 24 NORTH LAWNDALE 24 NORTH LAWNDALE 24 NORTH LAWNDALE 24 NORTH LAWNDALE 24 WEST GARFIELD PARK 24 NORTH LAWNDALE 24 NORTH LAWNDALE 24 NORTH LAWNDALE 24 NORTH LAWNDALE 24 WEST GARFIELD PARK 24 NORTH LAWNDALE 24 NORTH LAWNDALE 24 WEST GARFIELD PARK 24 WEST GARFIELD PARK 26 NORTH LAWNDALE 27 WEST GARFIELD PARK 27 NORTH LAWNDALE | Partially Verified Partially Verified Unverified - Partially Verified Partially Verified Unverified - Partially Verified - Partially Verified - Unverified - Unverified - Unverified - Partially Verified Partially Verified Unverified - Partially Verified Unverified - Unverified - Unverified - Partially Verified Unverified - Partially Verified Partially Verified | 2/8/1982 - - - - - - 2/18/1986 - 6/8/1987 - - - - - - - - - - - - - - - - - - - |
| 16-13-320-007-0000 16-23-106-020-0000 16-13-413-028-0000 16-23-306-008-0000 16-23-306-015-0000 16-13-410-0000 16-13-404-005-0000 16-13-305-041-0000 16-23-305-031-0000 16-15-416-022-0000 16-15-427-036-0000 16-15-427-036-0000 16-15-427-036-0000 16-15-416-022-00000 16-15-416-022-00000 16-15-416-036-00000 16-15-416-036-00000 16-15-416-036-000000000000000000000000000000000 | 1245 S MILLARD AVE 4042 W POLK ST 1623 S LAWNDALE AVE 1421 S TRUMBULL AVE 1649 S LAWNDALE AVE 135 S CENTRAL PARK AVE 1601 S RIDGEWAY AVE 3155 W OGDEN AVE 1488 S DRAKE AVE 4228 W TAYLOR ST 1634 S LAWNDALE AVE 4114 W ROOSEVELT RD 1353 S KOMENSKY AVE 1603 S CENTRAL PARK AVE 4035 W FIFTH AVE | Owned by City | RS-3 RT-4 RT-4 RT-4 B3-2 B3-2 RT-4 M1-2 RT-4 C1-2 RT-4 B3-2 RT-4 | 24 WEST GARFIELD PARK 24 NORTH LAWNDALE 24 NORTH LAWNDALE 24 NORTH LAWNDALE 24 RORTH LAWNDALE 24 NORTH LAWNDALE 24 NORTH LAWNDALE 24 NORTH LAWNDALE 24 WEST GARFIELD PARK 24 NORTH LAWNDALE 24 WEST GARFIELD PARK | Partially Verified Partially Verified Unverified - Partially Verified Unverified - Partially Verified - Partially Verified - Unverified - Unverified - Partially Verified Unverified - Partially Verified Unverified - Partially Verified Unverified - Partially Verified Partially Verified Partially Verified Partially Verified | 2/8/1982 - - - - - - 2/18/1986 - 6/8/1987 - |
| 16-13-320-007-0000 16-23-106-020-0000 16-13-413-028-0000 16-23-306-008-0000 16-23-306-015-0000 16-23-306-015-0000 16-23-305-041-0000 16-24-301-003-0000 16-23-305-032-0000 16-15-416-022-0000 16-23-305-032-0000 16-15-416-022-0000 16-23-400-001-0000 16-22-215-018-0000 16-22-215-018-0000 16-22-215-018-0000 16-22-215-018-0000 16-22-215-018-0000 16-22-215-018-0000 | 1245 S MILLARD AVE 4042 W POLK ST 1623 S LAWNDALE AVE 1421 S TRUMBULL AVE 1649 S LAWNDALE AVE 1313 S CENTRAL PARK AVE 1601 S RIDGEWAY AVE 3155 W OGDEN AVE 1648 S DRAKE AVE 4228 W TAYLOR ST 1634 S LAWNDALE AVE 4114 W ROOSEVELT RD 1353 S KOMENSKY AVE 1603 S CENTRAL PARK AVE 4035 W FIFTH AVE 4216 S KEELER AVE 4214 W FIFTH AVE | Owned by City | RS-3 RT-4 RT-4 RT-4 RT-4 B3-2 B3-2 RT-4 M1-2 RT-4 C1-2 RT-4 B3-2 RT-4 RT-4 RT-4 | 24 WEST GARFIELD PARK 24 NORTH LAWNDALE 24 NORTH LAWNDALE 24 RORTH LAWNDALE 24 RORTH LAWNDALE 24 NORTH LAWNDALE 24 NORTH LAWNDALE 24 NORTH LAWNDALE 24 WEST GARFIELD PARK 24 NORTH LAWNDALE 24 WEST GARFIELD PARK 24 NORTH LAWNDALE 24 WEST GARFIELD PARK 24 WEST GARFIELD PARK 24 AUSTIN | Partially Verified Unverified Unverified Partially Verified Partially Verified Unverified Unverified Unverified Unverified Unverified Unverified Unverified Partially Verified Partially Verified Unverified Unverified Unverified | 2/8/1982 - - - - - - 2/18/1986 - 6/8/1987 - - - - - - - - - - - - - - - - - - - |
| 16-13-320-007-0000 16-23-106-020-0000 16-23-306-008-0000 16-23-306-008-0000 16-23-306-015-0000 16-23-306-015-0000 16-23-305-015-0000 16-23-305-041-0000 16-23-305-041-0000 16-23-400-03-0000 16-15-416-022-0000 16-15-427-036-0000 16-15-427-036-0000 16-22-215-018-0000 16-22-203-036-0000 16-15-412-010-0000 16-15-412-010-0000 16-15-412-010-0000 16-15-412-010-0000 16-15-412-010-0000 16-15-412-010-0000 16-15-412-010-0000 16-15-312-035-00000 16-15-312-035-00000 | 1245 S MILLARD AVE 4042 W POLK ST 1623 S LAWNDALE AVE 1421 S TRUMBULL AVE 1413 S CENTRAL PARK AVE 1601 S RIDGEWAY AVE 3155 W OGDEN AVE 1648 S DRAKE AVE 4228 W TAYLOR ST 1634 S LAWNDALE AVE 4114 W ROOSEVELT RD 1353 S KOMENSKY AVE 1603 S CENTRAL PARK AVE 4035 W FIFTH AVE 4214 W FIFTH AVE 4216 W FIFTH AVE 4706 W FIFTH AVE | Owned by City | RS-3 RT-4 RT-4 RT-4 RT-4 B3-2 B3-2 RT-4 M1-2 RT-4 C1-2 RT-4 B3-2 RT-4 RT-4 | 24 WEST GARFIELD PARK 24 NORTH LAWNDALE 24 NORTH LAWNDALE 24 NORTH LAWNDALE 24 EAST GARFIELD PARK 24 NORTH LAWNDALE 24 NORTH LAWNDALE 24 NORTH LAWNDALE 24 WEST GARFIELD PARK 24 NORTH LAWNDALE 24 WEST GARFIELD PARK 24 NORTH LAWNDALE 24 WEST GARFIELD PARK 24 WEST GARFIELD PARK | Partially Verified Partially Verified Unverified - Partially Verified Unverified - Partially Verified - Partially Verified - Unverified - Unverified - Partially Verified Unverified - Partially Verified Unverified - Partially Verified Unverified - Partially Verified Partially Verified Partially Verified Partially Verified | 2/8/1982 - - - - - - 2/18/1986 - 6/8/1987 - - - - - - - - - - - - - - - - - - - |
| 16-13-320-007-0000 16-23-106-020-0000 16-13-413-028-0000 16-23-306-008-0000 16-23-310-0000 16-23-306-015-0000 16-13-305-041-0000 16-23-305-041-0000 16-23-305-041-0000 16-23-400-063-0000 16-15-416-022-0000 16-15-416-022-0000 16-23-305-032-0000 16-15-412-010-0000 16-23-400-001-0000 16-23-400-001-0000 16-15-412-010-0000 16-15-412-013-0000 16-15-13-13-035-0000 16-15-13-13-035-0000 16-15-1312-035-0000 16-15-1312-035-0000 | 1245 S MILLARD AVE 4042 W POLK ST 1623 S LAWNDALE AVE 1421 S TRUMBULL AVE 1649 S LAWNDALE AVE 135 S CENTRAL PARK AVE 1315 S CONTRAL PARK AVE 4015 S N OGDEN AVE 4228 W TAYLOR ST 1634 S LAWNDALE AVE 4114 W RODSEVELT RD 1353 S KOMENSKY AVE 1603 S CENTRAL PARK AVE 4035 W FIFTH AVE 1246 S KEELER AVE 4214 W FIFTH AVE 4716 W FIFTH AVE 4716 W FIFTH AVE 814 S PULSSKI RD | Owned by City - | RS-3 RT-4 RT-4 RT-4 RT-4 B3-2 B3-2 RT-4 M1-2 RT-4 C1-2 RT-4 B3-2 RT-4 RT-4 RT-4 RT-4 M1-2 B3-2 | 24 WEST GARFIELD PARK 24 NORTH LAWNDALE 24 NORTH LAWNDALE 24 NORTH LAWNDALE 24 FAST GARFIELD PARK 24 NORTH LAWNDALE 24 WEST GARFIELD PARK 24 NORTH LAWNDALE 24 NORTH LAWNDALE 24 NORTH LAWNDALE 24 WEST GARFIELD PARK 24 NORTH LAWNDALE 24 WEST GARFIELD PARK 24 NORTH LAWNDALE 24 WEST GARFIELD PARK 24 AUSTIN 24 WEST GARFIELD PARK 24 AUSTIN 24 WEST GARFIELD PARK | Partially Verified Partially Verified Unverified - Partially Verified Partially Verified Unverified - Partially Verified - Partially Verified - Unverified - Unverified - Unverified - Partially Verified - Partially Verified Unverified - Unverified - Unverified - Unverified - Unverified - Partially Verified - Partially Verified - Partially Verified - Partially Verified - Unverified - Unverified - Unverified - Unverified - Unverified - | 2/8/1982 - - - - - - 2/18/1986 - 6/8/1987 - - - - - - - - - - - - - - - - - - - |
| 16-13-320-007-0000 16-23-106-020-0000 16-13-413-028-0000 16-23-306-008-0000 16-23-306-008-0000 16-23-306-015-0000 16-13-404-005-0000 16-23-305-041-0000 16-23-305-041-0000 16-23-400-063-0000 16-15-416-022-0000 16-15-427-036-0000 16-15-427-036-0000 16-15-427-036-0000 16-15-412-010-0000 16-15-412-010-0000 16-15-412-010-0000 16-15-412-010-0000 16-15-412-010-0000 16-15-412-010-0000 16-15-412-010-0000 16-15-412-010-0000 16-15-412-010-0000 16-15-412-010-0000 16-15-412-010-0000 16-15-412-010-0000 16-15-412-010-0000 16-15-412-010-0000 16-15-412-010-0000 16-15-412-010-0000 16-15-412-010-0000 16-15-412-010-0000 16-15-412-010-0000 16-15-412-010-0000 | 1245 S MILLARD AVE 4042 W POLK ST 1623 S LAWNDALE AVE 1421 S TRUMBULL AVE 1649 S LAWNDALE AVE 713 S CENTRAL PARK AVE 1601 S RIDGEWAY AVE 3155 W OGDEN AVE 1648 S DRAKE AVE 4228 W TAYLOR ST 1634 S LAWNDALE AVE 4114 W ROOSEVELT RD 1353 S KOMENSKY AVE 1603 S CENTRAL PARK AVE 4035 W FIFTH AVE 1246 S KEELER AVE 4214 W FIFTH AVE 4706 W FIFTH AVE 4145 PULASKI RD 1618 S RIDGEWAY AVE | Owned by City | RS-3 RT-4 RT-4 RT-4 RT-4 B3-2 B3-2 RT-4 C1-2 RT-4 B3-2 RT-4 B3-2 RT-4 RT-4 M1-2 B3-2 RT-4 | 24 WEST GARFIELD PARK 24 NORTH LAWNDALE 24 NORTH LAWNDALE 24 NORTH LAWNDALE 24 EAST GARFIELD PARK 24 NORTH LAWNDALE 24 WEST GARFIELD PARK 24 NORTH LAWNDALE 24 WEST GARFIELD PARK 24 AUSTIN 24 WEST GARFIELD PARK 24 NORTH LAWNDALE 24 WEST GARFIELD PARK 24 NORTH LAWNDALE 24 WEST GARFIELD PARK 24 NORTH LAWNDALE 24 EAST GARFIELD PARK 24 NORTH LAWNDALE | Partially Verified Partially Verified Unverified Partially Verified Unverified Partially Verified Unverified | 2/8/1982 - - - 2/18/1986 - 6/8/1987 - - 8/24/2004 - 10/14/1977 - |
| 16-13-320-007-0000 16-23-106-020-0000 16-13-413-028-0000 16-23-306-008-0000 16-23-306-015-0000 16-13-410-0000 16-13-404-005-0000 16-13-305-041-0000 16-23-305-041-0000 16-23-305-032-0000 16-15-416-022-0000 16-15-427-036-0000 16-15-427-036-0000 16-15-427-036-0000 16-15-427-036-0000 16-15-412-010-0000 16-15-412-010-0000 16-15-412-010-0000 16-15-414-047-0000 16-15-312-035-0000 16-15-312-035-0000 16-15-314-047-0000 16-13-314-047-0000 16-13-312-035-0000 16-13-312-035-0000 16-13-312-035-0000 16-13-312-035-0000 16-13-312-035-0000 16-13-312-035-0000 16-13-312-035-0000 16-13-312-035-0000 16-13-312-035-0000 16-13-312-035-0000 16-13-312-035-0000 16-13-312-035-0000 16-13-312-035-0000 16-13-312-035-0000 16-13-312-035-0000 16-13-312-035-0000 | 1245 S MILLARD AVE 4042 W POLK ST 1623 S LAWNDALE AVE 1421 S TRUMBULL AVE 1649 S LAWNDALE AVE 1610 S RIDGEWAY AVE 1355 W OGDEN AVE 1668 S PORAKE AVE 4228 W TAYLOR ST 1634 S LAWNDALE AVE 4114 W ROOSEVELT RD 1353 S KOMENSKY AVE 1603 S CENTRAL PARK AVE 4035 W FIFTH AVE 1246 S KEELER AVE 4214 W FIFTH AVE 4706 W FIFTH AVE 1361 S ROMENSKY AVE 1561 S KEELER AVE 1214 S REGEWAY AVE 1501 W FIFTH AVE 1501 S REGEWAY AVE 1501 W LEXINGTON ST 1505 M POLK ST 1505 S TRUMBULL AVE | Owned by City | RS-3 RT-4 RT-4 RT-4 RT-4 B3-2 B3-2 RT-4 C1-2 RT-4 B3-2 RT-4 RT-4 M1-2 B3-2 RT-4 RT-4 M1-2 B3-2 RT-4 | 24 WEST GARFIELD PARK 24 NORTH LAWNDALE 24 WEST GARFIELD PARK 24 NORTH LAWNDALE 24 WEST GARFIELD PARK 24 NORTH LAWNDALE 24 EAST GARFIELD PARK 24 NORTH LAWNDALE 24 EAST GARFIELD PARK 24 WEST GARFIELD PARK 24 NORTH LAWNDALE 24 EAST GARFIELD PARK 24 NORTH LAWNDALE | Partially Verified Partially Verified Partially Verified Partially Verified Unverified Partially Verified Partially Verified Unverified Unverified Unverified Partially Verified Unverified Unverified Unverified Unverified Unverified Unverified Unverified Unverified Unverified Partially Verified Unverified Partially Verified Unverified Unverified Unverified Partially Verified Partially Verified | 2/8/1982 - - - 2/18/1986 - 6/8/1987 - - 8/24/2004 - 10/14/1977 - |
| 16-13-320-007-0000 16-23-106-020-0000 16-23-106-020-0000 16-23-306-008-0000 16-23-306-008-0000 16-23-306-015-0000 16-23-305-015-0000 16-23-305-041-0000 16-23-305-041-0000 16-23-400-063-0000 16-15-416-022-0000 16-15-416-022-0000 16-15-427-036-0000 16-15-427-036-0000 16-15-412-010-0000 16-15-412-010-0000 16-15-412-010-0000 16-15-414-047-0000 16-15-414-047-0000 16-13-414-047-0000 16-13-414-07-0000 16-13-417-015-0000 16-13-32-00000 16-14-408-022-0000 16-15-1417-015-0000 | 1245 S MILLARD AVE 4042 W POLK ST 1623 S LAWNDALE AVE 1621 S TRUMBULL AVE 1649 S LAWNDALE AVE 1733 S CENTRAL PARK AVE 1601 S RIDGEWAY AVE 3155 W OGDEN AVE 1648 S DRAKE AVE 4228 W TAYLOR ST 1634 S LAWNDALE AVE 4114 W ROOSEVELT RD 1353 S KOMENSKY AVE 1603 S CENTRAL PARK AVE 4035 W FIFTH AVE 1246 S KEELER AVE 4214 W FIFTH AVE 4706 W FIFTH AVE 814 S PULASKI RD 1618 S RIDGEWAY AVE 3501 W LEXINGTON ST 3956 W POLK ST 1449 S TRUMBULL AVE 3908 W GRENSHAW ST | Owned by City | RS-3 RT-4 RT-4 RT-4 RT-4 B3-2 B3-2 RT-4 C1-2 RT-4 B3-2 RT-4 RT-4 RT-4 RT-4 RT-4 RT-4 RT-4 RT-4 | 24 WEST GARFIELD PARK 24 NORTH LAWNDALE 24 NORTH LAWNDALE 24 NORTH LAWNDALE 24 EAST GARFIELD PARK 24 NORTH LAWNDALE 24 WEST GARFIELD PARK 24 NORTH LAWNDALE 24 WEST GARFIELD PARK 24 NORTH LAWNDALE 24 WEST GARFIELD PARK 24 AUSTIN 24 WEST GARFIELD PARK 24 NORTH LAWNDALE 24 RAST GARFIELD PARK 25 CARFIELD PARK 26 NORTH LAWNDALE 26 TARFIELD PARK 27 NORTH LAWNDALE 28 CAST GARFIELD PARK 28 NORTH LAWNDALE 29 CAST GARFIELD PARK 24 NORTH LAWNDALE 24 NORTH LAWNDALE | Partially Verified Partially Verified Onverified Partially Verified Partially Verified Unverified Partially Verified Partially Verified Onverified Unverified Onverified Partially Verified Partially Verified Unverified Unverified Unverified Unverified Onverified Partially Verified Partially Verified Unverified Unverified Unverified Unverified Unverified Unverified Onverified Onverified Onverified Unverified | 2/8/1982 - - 2/18/1986 - 6/8/1987 - 8/24/2004 - 10/14/1977 - - 6/7/1979 - |
| 16-13-320-007-0000 16-23-106-020-0000 16-23-306-008-0000 16-23-306-008-0000 16-23-306-015-0000 16-23-306-015-0000 16-23-305-041-0000 16-23-305-041-0000 16-23-305-032-0000 16-13-416-022-0000 16-13-416-022-0000 16-13-416-022-0000 16-13-417-010-0000 16-23-305-032-0000 16-15-412-010-0000 16-15-412-010-0000 16-15-412-010-0000 16-15-312-035-0000 16-15-312-035-0000 16-15-312-035-0000 16-15-312-035-0000 16-15-312-035-0000 16-15-312-035-0000 16-15-312-035-0000 16-15-312-035-0000 16-15-312-035-0000 16-15-312-035-0000 16-15-312-035-0000 16-15-312-035-0000 16-15-312-035-0000 16-13-312-035-0000 16-14-038-020-0000 16-14-33-044-0000 16-14-323-044-0000 16-12-12-17-015-0000 16-12-12-17-015-0000 16-12-12-17-015-0000 | 1245 S MILLARD AVE 4042 W POLK ST 1623 S LAWNDALE AVE 1421 S TRUMBULL AVE 1649 S LAWNDALE AVE 135 S CENTRAL PARK AVE 1601 S RIDGEWAY AVE 3155 W OGDEN AVE 4228 W TAYLOR ST 1634 S LAWNDALE AVE 4114 W RODSEVELT RD 1353 S KOMENSKY AVE 1603 S CENTRAL PARK AVE 4035 W FIFTH AVE 1246 S KEELER AVE 4214 W FIFTH AVE 4216 W FIFTH AVE 1563 S RIDGEWAY AVE 1563 S RIDGEWAY AVE 1563 S RIDGEWAY AVE 1563 W POLK ST 1449 S TRUMBULL AVE 4308 W GRENSHAW ST 4406 W 1671 ST 4406 W GRENSHAW ST 4406 W GRENSHAW ST 4406 W 1671 ST | Owned by City | RS-3 RT-4 RT-4 RT-4 RT-4 B3-2 B3-2 RT-4 M1-2 RT-4 B3-2 RT-4 RT-4 M1-2 B3-2 RT-4 RT-4 RT-4 RT-4 RT-4 RT-4 RT-4 RT-4 | 24 WEST GARFIELD PARK 24 NORTH LAWNDALE 24 NORTH LAWNDALE 24 NORTH LAWNDALE 24 EAST GARFIELD PARK 24 NORTH LAWNDALE 24 WEST GARFIELD PARK 24 NORTH LAWNDALE 24 WEST GARFIELD PARK 24 AUSTIN 24 WEST GARFIELD PARK 24 NORTH LAWNDALE 24 SAST GARFIELD PARK 24 NORTH LAWNDALE 24 EAST GARFIELD PARK 24 NORTH LAWNDALE 24 EAST GARFIELD PARK 24 NORTH LAWNDALE 24 EAST GARFIELD PARK 24 NORTH LAWNDALE | Partially Verified Unverified Unverified Partially Verified Partially Verified Partially Verified Unverified Partially Verified Unverified Unverified Partially Verified Unverified Partially Verified Unverified Partially Verified Partially Verified Partially Verified Partially Verified | 2/8/1982 - - - 2/18/1986 - 6/8/1987 - - 8/24/2004 - 10/14/1977 - |
| 16-13-320-007-0000 16-23-106-020-0000 16-23-306-008-0000 16-23-306-008-0000 16-23-306-015-0000 16-23-306-015-0000 16-23-306-015-0000 16-23-305-041-0000 16-23-305-041-0000 16-23-305-032-0000 16-15-416-022-0000 16-15-427-036-0000 16-15-427-036-0000 16-22-215-018-0000 16-22-215-018-0000 16-15-412-010-0000 16-15-412-010-0000 16-15-412-010-0000 16-15-414-047-0000 16-15-312-035-0000 16-15-312-035-0000 16-15-312-035-0000 16-15-312-035-0000 16-15-312-035-0000 16-15-312-035-0000 16-15-312-035-0000 16-15-312-035-0000 16-15-312-035-0000 16-15-312-035-0000 16-15-312-035-0000 16-13-312-035-0000 16-14-408-022-0000 16-13-312-035-0000 16-14-039-020-0000 16-22-17-015-0000 16-22-17-015-0000 16-22-17-015-0000 16-22-17-015-0000 | 1245 S MILLARD AVE 4042 W POLK ST 1623 S LAWNDALE AVE 1621 S TRUMBULL AVE 1649 S LAWNDALE AVE 1601 S RIDGEWAY AVE 1315 S W OGDEN AVE 1601 S RIDGEWAY AVE 1355 W OGDEN AVE 1648 S DRAKE AVE 4228 W TAYLOR ST 1634 S LAWNDALE AVE 4114 W ROOSEVELT RD 1353 S KOMENSKY AVE 1603 S CENTRAL PARK AVE 4035 W FIFTH AVE 1246 S KEELER AVE 4214 W FIFTH AVE 814 S PULASKI RD 1618 S RIDGEWAY AVE 3501 W LEXINGTON ST 3956 W POLK ST 1449 S TRUMBULL AVE 3908 W GRENSHAW ST 14406 W 16TH ST 13517 W 12TH PL | Owned by City | RS-3 RT-4 RT-4 RT-4 RT-4 B3-2 B3-2 RT-4 C1-2 RT-4 B3-2 RT-4 RT-4 M1-2 B3-2 RT-4 RT-4 M1-2 B3-2 RT-4 | 24 WEST GARFIELD PARK 24 NORTH LAWNDALE 24 WEST GARFIELD PARK 24 NORTH LAWNDALE 24 EAST GARFIELD PARK 24 NORTH LAWNDALE | Partially Verified Partially Verified Partially Verified Partially Verified Unverified Partially Verified Partially Verified Unverified Unverified Partially Verified Unverified Partially Verified Unverified Partially Verified Unverified Unverified Unverified Partially Verified Unverified Partially Verified Unverified Unverified Unverified Unverified Unverified Unverified Unverified Unverified Partially Verified Unverified Unverified Unverified Unverified Unverified Unverified | 2/8/1982 - - 2/18/1986 - 6/8/1987 - 8/24/2004 - 10/14/1977 - - 6/7/1979 - |
| 16-13-320-007-0000 16-23-106-020-0000 16-23-306-008-0000 16-23-306-008-0000 16-23-306-015-0000 16-23-306-015-0000 16-23-305-015-0000 16-23-305-041-0000 16-23-305-041-0000 16-23-400-063-0000 16-15-416-022-0000 16-15-416-022-0000 16-15-427-036-0000 16-15-427-036-0000 16-15-421-010-0000 16-15-412-010-0000 16-15-412-010-0000 16-15-414-047-0000 16-15-414-047-0000 16-13-414-047-0000 16-13-413-04-04000 16-13-23-040-0000 16-13-23-040-0000 16-13-23-040-0000 16-13-312-035-0000 16-13-312-035-0000 16-13-312-035-0000 16-13-312-035-0000 16-13-312-035-0000 16-13-312-035-0000 16-13-312-035-0000 16-13-312-035-0000 16-13-312-035-0000 16-13-312-035-0000 16-13-312-035-00000 16-13-312-035-00000 16-13-312-035-00000000 16-13-312-035-0000000000000000000000000000000000 | 1245 S MILLARD AVE 4042 W POLK ST 1623 S LAWNDALE AVE 1421 S TRUMBULL AVE 1649 S LAWNDALE AVE 135 S CENTRAL PARK AVE 1601 S RIDGEWAY AVE 3155 W OGDEN AVE 1355 W OGDEN AVE 1485 S DRAKE AVE 4228 W TAYLOR ST 1634 S LAWNDALE AVE 4114 W ROOSEVELT RD 1353 S KOMENSKY AVE 1603 S CENTRAL PARK AVE 4035 W FIFTH AVE 1246 S KEELER AVE 4214 W FIFTH AVE 4706 W FIFTH AVE 814 S PULASKI RD 1618 S RIDGEWAY AVE 3501 W LEXINGTON ST 3956 W POLK ST 1449 S TRUMBULL AVE 3908 W GRENSHAW ST 4406 W 16TH ST 4406 W 16TH ST 3517 W 12TH PL 1619 S HAMLIN AVE | Owned by City | RS-3 RT-4 RT-4 RT-4 RT-4 B3-2 B3-2 RT-4 M1-2 RT-4 B3-2 RT-4 RT-4 RT-4 RT-4 B3-2 RT-4 RT-4 B3-2 RT-4 RT-4 RT-4 B3-2 RT-4 RT-4 | 24 WEST GARFIELD PARK 24 NORTH LAWNDALE 24 NORTH LAWNDALE 24 NORTH LAWNDALE 24 EAST GARFIELD PARK 24 NORTH LAWNDALE 24 WEST GARFIELD PARK 24 NORTH LAWNDALE 24 WEST GARFIELD PARK 24 NORTH LAWNDALE 24 WEST GARFIELD PARK 24 NORTH LAWNDALE | Partially Verified Partially Verified Partially Verified Partially Verified Unverified Partially Verified Unverified Unverified Partially Verified Partially Verified Partially Verified Unverified Unverified Unverified Unverified Unverified Unverified Unverified Partially Verified Partially Verified Unverified Partially Verified Partially Verified | 2/8/1982 - 2/18/1986 - 6/8/1987 - 8/24/2004 - 10/14/1977 - 6/7/1979 - |
| 16-13-320-007-0000 16-23-106-020-0000 16-23-306-008-0000 16-23-306-008-0000 16-23-306-015-0000 16-13-410-0000 16-23-305-041-0000 16-23-305-041-0000 16-23-305-041-0000 16-23-400-063-0000 16-15-416-022-0000 16-15-416-022-0000 16-15-412-010-0000 16-23-305-032-0000 16-15-412-010-0000 16-15-414-040-0000 16-23-304-0000 16-15-414-010-0000 16-15-414-010-0000 16-15-414-07-0000 16-13-304-0000 16-13-304-0000 16-13-304-0000 16-13-304-0000 16-13-312-035-0000 16-13-312-035-0000 16-13-312-035-0000 16-13-312-035-0000 16-13-312-035-0000 16-13-312-035-0000 16-13-312-035-0000 16-13-312-035-0000 16-13-312-035-0000 16-13-312-035-0000 16-13-312-035-0000 | 1245 S MILLARD AVE 4042 W POLK ST 1623 S LAWNDALE AVE 1421 S TRUMBULL AVE 1649 S LAWNDALE AVE 1313 S CENTRAL PARK AVE 1601 S RIDGEWAY AVE 3155 W OGDEN AVE 4228 W TAYLOR ST 1634 S LAWNDALE AVE 4114 W RODSEVELT RD 1353 S KOMENSKY AVE 1603 S CENTRAL PARK AVE 4035 W FIFTH AVE 1246 S KEELER AVE 4214 W FIFTH AVE 4216 W FIFTH AVE 1618 S RIDGEWAY AVE 3051 W LEXINGTON ST 3956 W POLK ST 1449 S TRUMBULL AVE 4306 W FIFTH AVE 4308 W GRENSHAW ST 4406 W IFTH ST 4406 W IFTH ST 4406 W IFTH ST 4416 S TRUMBULL AVE 4416 W GRENSHAW ST 4406 W IFTH ST 4416 S TRUMBULL AVE 4416 | Owned by City | RS-3 RT-4 RT-4 RT-4 RT-4 RT-4 B3-2 B3-2 RT-4 M1-2 RT-4 B3-2 RT-4 RT-4 RT-4 RT-4 RT-4 RT-4 RT-4 RT-4 | 24 WEST GARFIELD PARK 24 NORTH LAWNDALE 24 NORTH LAWNDALE 24 NORTH LAWNDALE 24 EAST GARFIELD PARK 24 NORTH LAWNDALE 24 WEST GARFIELD PARK 24 NORTH LAWNDALE 24 WEST GARFIELD PARK 24 NORTH LAWNDALE 24 WEST GARFIELD PARK 24 NORTH LAWNDALE 24 EAST GARFIELD PARK 24 NORTH LAWNDALE 24 EAST GARFIELD PARK 24 NORTH LAWNDALE | Partially Verified Unverified Unverified Partially Verified Partially Verified Partially Verified Unverified Partially Verified Partially Verified | 2/8/1982 - 2/18/1986 - 6/8/1987 - 8/24/2004 - 10/14/1977 - 6/7/1979 - 1/6/1984 - |
| 16-13-320-007-0000 16-23-106-020-0000 16-13-413-028-0000 16-23-306-008-0000 16-23-306-015-0000 16-13-410-0000 16-13-410-0000 16-13-305-041-0000 16-13-305-041-0000 16-13-410-0000 16-13-410-0000 16-15-410-0000 16-15-410-0000 16-15-410-0000 16-15-410-0000 16-15-410-0000 16-15-410-0000 16-15-410-0000 16-15-410-0000 16-15-410-0000 16-15-410-0000 16-15-410-0000 16-15-312-035-0000 16-15-312-035-0000 16-15-312-035-0000 16-15-312-035-0000 16-15-312-035-0000 16-15-312-035-0000 16-22-310-0000 16-23-310-0000 16-23-310-0000 16-23-300-0000 16-23-300-0000 16-23-300-0000 16-23-3000000 16-23-30000000000000000000000000000000000 | 1245 S MILLARD AVE 4042 W POLK ST 1623 S LAWNDALE AVE 1621 S TRUMBULL AVE 1649 S LAWNDALE AVE 1601 S RIDGEWAY AVE 1315 W OGDEN AVE 1601 S RIDGEWAY AVE 1355 W OGDEN AVE 1648 S DRAKE AVE 4228 W TAYLOR ST 1634 S LAWNDALE AVE 4114 W ROOSEVELT RD 1353 S KOMENSKY AVE 1603 S CENTRAL PARK AVE 4035 W FIFTH AVE 1246 S KEELER AVE 4214 W FIFTH AVE 814 S PULASKI RD 1618 S RIDGEWAY AVE 3501 W LEXINGTON ST 3956 W POLK ST 1449 S TRUMBULL AVE 3908 W GRENSHAW ST 4406 W 16TH ST 3517 W 12TH PL 1619 S HAMLIN AVE 1324 S KEDVALE AVE 801 S KARLOV AVE | Owned by City | RS-3 RT-4 RT-4 RT-4 RT-4 B3-2 B3-2 RT-4 C1-2 RT-4 B3-2 RT-4 RT-4 M1-2 B3-2 RT-4 RT-4 RT-4 RT-4 RT-4 RT-4 RT-4 RT-4 | 24 WEST GARFIELD PARK 24 NORTH LAWNDALE 24 WEST GARFIELD PARK 24 NORTH LAWNDALE 24 WEST GARFIELD PARK 24 NORTH LAWNDALE 24 WEST GARFIELD PARK 24 NORTH LAWNDALE | Partially Verified Unverified Unverified Partially Verified Unverified Partially Verified Unverified Unverified Unverified Unverified Partially Verified Unverified Unverified Partially Verified Unverified Unverified Unverified Unverified Unverified Unverified Unverified Unverified Unverified Partially Verified Unverified Partially Verified Unverified Partially Verified Partially Verified Partially Verified Partially Verified Partially Verified Partially Verified | 2/8/1982 - 2/18/1986 - 6/8/1987 - 8/24/2004 - 10/14/1977 - 6/7/1979 - 1/6/1984 - 6/20/1978 - 9/4/1979 - |
| 16-13-320-007-0000 16-23-106-020-0000 16-23-106-020-0000 16-23-306-008-0000 16-23-306-008-0000 16-23-306-015-0000 16-23-305-015-0000 16-23-305-015-0000 16-23-305-041-0000 16-23-400-063-0000 16-15-416-022-0000 16-15-416-022-0000 16-15-427-036-0000 16-15-427-036-0000 16-15-427-036-0000 16-15-412-010-0000 16-15-412-010-0000 16-15-414-047-0000 16-15-414-047-0000 16-13-414-047-0000 16-13-414-047-0000 16-13-414-047-0000 16-13-414-047-0000 16-13-312-035-0000 16-13-312-035-0000 16-13-312-035-0000 16-13-312-035-0000 16-13-312-035-0000 16-13-312-035-0000 16-13-312-035-0000 16-13-312-035-0000 16-13-312-035-0000 16-13-312-035-0000 16-13-312-035-0000 16-13-312-035-0000 16-13-312-035-0000 16-13-312-035-00000 16-13-312-035-0000 16-13-312-035-0000 16-13-312-035-0000 16-23-304-00000 16-23-304-00000 16-23-304-000000 16-23-304-00000000000000000000000000000000 | 1245 S MILLARD AVE 4042 W POLK ST 1623 S LAWNDALE AVE 1421 S TRUMBULL AVE 1649 S LAWNDALE AVE 135 S CENTRAL PARK AVE 1601 S RIDGEWAY AVE 3155 W OGDEN AVE 1355 W OGDEN AVE 1484 S DRAKE AVE 4228 W TAYLOR ST 1634 S LAWNDALE AVE 4114 W ROOSEVELT RD 1333 S KOMENSKY AVE 1603 S CENTRAL PARK AVE 4035 W FIFTH AVE 1246 S KEELER AVE 4214 W FIFTH AVE 4216 S FULLSKI RD 1618 S RIDGEWAY AVE 3501 W LEXINGTON ST 3956 W POLK ST 1449 S TRUMBULL AVE 3908 W GRENSHAW ST 4406 W 16TH ST 3517 W 12TH PL 1619 S HAMLIN AVE 1324 S KEDVALE AVE 801 S KARLOV AVE | Owned by City | RS-3 RT-4 RT-4 RT-4 RT-4 RT-2 B3-2 RT-4 M1-2 RT-4 C1-2 RT-4 B3-2 RT-4 RT-4 RT-4 RT-4 RT-4 B3-2 RT-4 RT-4 RT-4 RT-4 RT-4 RT-4 RT-4 RT-4 | 24 WEST GARFIELD PARK 24 NORTH LAWNDALE 24 NORTH LAWNDALE 24 NORTH LAWNDALE 24 EAST GARFIELD PARK 24 NORTH LAWNDALE 24 WEST GARFIELD PARK 24 NORTH LAWNDALE 24 WEST GARFIELD PARK 24 NORTH LAWNDALE 24 WEST GARFIELD PARK 24 NORTH LAWNDALE 24 WEST GARFIELD PARK 24 WEST GARFIELD PARK 24 NORTH LAWNDALE 24 NORTH LAWNDALE 24 NORTH LAWNDALE 24 NORTH LAWNDALE | Partially Verified Partially Verified Partially Verified Partially Verified Unverified Partially Verified Unverified Unverified Unverified Unverified Unverified Unverified Unverified Partially Verified Unverified Partially Verified | 2/8/1982 - 2/18/1986 - 6/8/1987 - 8/24/2004 - 10/14/1977 - 6/7/1979 - 1/6/1984 - |
| 16-13-320-007-0000 16-23-106-020-0000 16-23-3106-020-0000 16-23-306-008-0000 16-23-306-008-0000 16-23-306-015-0000 16-13-404-005-0000 16-23-305-041-0000 16-23-305-041-0000 16-23-305-032-0000 16-15-416-022-0000 16-15-417-036-0000 16-15-417-036-0000 16-15-417-036-0000 16-15-417-036-0000 16-15-417-036-0000 16-15-417-036-0000 16-15-417-036-0000 16-15-417-036-0000 16-15-417-036-0000 16-15-417-036-0000 16-15-312-035-0000 16-15-312-035-0000 16-15-312-035-0000 16-15-312-035-0000 16-15-312-035-0000 16-15-312-035-0000 16-15-312-035-0000 16-15-312-035-0000 16-15-312-035-0000 16-15-312-035-0000 16-15-312-035-0000 16-15-312-035-0000 16-15-312-035-0000 16-15-312-035-0000 16-15-312-035-0000 16-15-312-035-0000 16-15-312-035-0000 16-15-312-035-0000 16-23-105-00000 16-23-105-00000 16-23-105-00000 16-23-105-00000 16-23-105-00000 | 1245 S MILLARD AVE 4042 W POLK ST 1623 S LAWNDALE AVE 1421 S TRUMBULL AVE 1649 S LAWNDALE AVE 135 S CENTRAL PARK AVE 1601 S RIDGEWAY AVE 3155 W OGDEN AVE 4228 W TAYLOR ST 1634 S LAWNDALE AVE 4114 W RODSEVELT RD 1353 S KOMENSKY AVE 1603 S CENTRAL PARK AVE 4035 W FIFTH AVE 1246 S KEELER AVE 4214 W FIFTH AVE 4214 W FIFTH AVE 1563 S RIDGEWAY AVE 1563 S RIDGEWAY AVE 1591 W FISH AVE 1618 S RIDGEWAY AVE 1591 W FISH AVE 1591 S HAMILIN AVE 1592 S KERNSHAW ST 1619 S HAMILIN AVE 1593 S KARLOV AVE 1545 S KARLOV AVE 1245 S KARLOV AVE 1245 S KARLOV AVE 1245 S KARLOV AVE | Owned by City | RS-3 RT-4 RT-4 RT-4 RT-4 B3-2 B3-2 RT-4 C1-2 RT-4 B3-2 RT-4 RT-4 RT-4 RT-4 RT-4 RT-4 RT-4 RT-4 | 24 WEST GARFIELD PARK 24 NORTH LAWNDALE 24 NORTH LAWNDALE 24 NORTH LAWNDALE 24 EAST GARFIELD PARK 24 NORTH LAWNDALE 24 WEST GARFIELD PARK 24 NORTH LAWNDALE 24 WEST GARFIELD PARK 24 NORTH LAWNDALE 24 WEST GARFIELD PARK 24 NORTH LAWNDALE 24 EAST GARFIELD PARK 24 NORTH LAWNDALE 24 PAST GARFIELD PARK 24 NORTH LAWNDALE | Partially Verified Unverified Unverified Partially Verified Partially Verified Partially Verified Unverified Partially Verified | 2/8/1982 - 2/18/1986 - 6/8/1987 - 8/24/2004 - 10/14/1977 - 6/7/1979 - 1/6/1984 - 6/20/1978 - 9/4/1979 - |
| 16-13-320-007-0000 16-23-106-020-0000 16-13-413-028-0000 16-23-306-008-0000 16-23-306-015-0000 16-13-410-0000 16-13-404-005-0000 16-13-305-041-0000 16-23-305-041-0000 16-13-410-0000 16-13-410-0000 16-13-410-0000 16-13-410-0000 16-13-410-0000 16-13-410-0000 16-13-410-0000 16-13-410-0000 16-13-410-0000 16-13-410-0000 16-13-410-0000 16-13-410-0000 16-13-410-0000 16-13-410-0000 16-13-410-0000 16-13-410-0000 16-13-410-0000 16-13-410-0000 16-13-410-0000 16-13-410-0000 16-13-410-0000 16-13-410-0000 16-13-410-0000 16-13-410-0000 16-13-310-0000 16-13-310-0000 16-13-310-0000 16-13-310-0000 16-13-310-0000 16-13-310-0000 16-13-310-0000 16-13-310-00000 16-13-310-00000 16-13-310-00000 16-13-310-00000 16-13-310-000000 16-13-310-000000000000000000000000000000 | 1245 S MILLARD AVE 4042 W POLK ST 1623 S LAWNDALE AVE 1621 S TRUMBULL AVE 1649 S LAWNDALE AVE 1601 S RIDGEWAY AVE 1315 W OGDEN AVE 1601 S RIDGEWAY AVE 1355 W OGDEN AVE 1648 S DRAKE AVE 4228 W TAYLOR ST 1634 S LAWNDALE AVE 4114 W ROOSEVELT RD 1353 S KOMENSKY AVE 1603 S CENTRAL PARK AVE 4035 W FIFTH AVE 1246 S KEELER AVE 4214 W FIFTH AVE 814 S PULASKI RD 1618 S RIDGEWAY AVE 3501 W LEXINGTON ST 3956 W POLK ST 1449 S TRUMBULL AVE 3908 W GRENSHAW ST 4406 W 16TH ST 1495 TRUMBULL AVE 3908 W GRENSHAW ST 4406 W 16TH ST 1517 W 12TH PL 1619 S HAMLIN AVE 1324 S KEDVALE AVE 801 S KARLOV AVE 1245 S KARLOV AVE 1215 S LAWNDALE AVE 4714 W FIFTH AVE | Owned by City | RS-3 RT-4 RT-4 RT-4 RT-4 RT-4 B3-2 RT-4 M1-2 RT-4 C1-2 RT-4 B3-2 RT-4 RT-4 M1-2 B3-2 RT-4 RT-4 M1-2 B3-2 RT-4 RT-4 RT-4 RT-4 RT-4 RT-4 RT-4 RT-4 | 24 WEST GARFIELD PARK 24 NORTH LAWNDALE 24 WEST GARFIELD PARK 24 NORTH LAWNDALE 24 WEST GARFIELD PARK 24 NORTH LAWNDALE 24 WEST GARFIELD PARK 24 NORTH LAWNDALE 24 EAST GARFIELD PARK 24 NORTH LAWNDALE | Partially Verified Unverified Unverified Unverified Partially Verified Unverified Partially Verified Unverified Unverified Unverified Unverified Partially Verified Unverified Unverified Unverified Unverified Unverified Unverified Unverified Unverified Unverified Partially Verified Unverified Partially Verified Unverified Partially Verified Unverified Unverified | 2/8/1982 - 2/18/1986 - 6/8/1987 - 8/24/2004 - 10/14/1977 - 6/7/1979 - 1/6/1984 - 6/20/1978 - 9/4/1979 - |
| 16-13-320-007-0000 16-23-106-020-0000 16-23-3106-020-0000 16-23-306-008-0000 16-23-306-008-0000 16-23-306-015-0000 16-23-305-041-0000 16-23-305-041-0000 16-23-305-041-0000 16-23-305-041-0000 16-23-305-032-0000 16-15-416-022-0000 16-15-417-010-0000 16-23-305-032-0000 16-15-412-010-0000 16-15-412-010-0000 16-15-412-010-0000 16-15-412-010-0000 16-15-312-035-00000 16-15-404-038-0000 16-15-312-035-00000 16-15-312-035-00000 16-15-312-035-00000 16-15-312-035-00000 16-15-312-035-00000 16-15-404-000000 16-22-212-034-00000 16-22-310-10000000000000000000000000000000 | 1245 S MILLARD AVE 4042 W POLK ST 1623 S LAWNDALE AVE 1421 S TRUMBULL AVE 1649 S LAWNDALE AVE 135 S CENTRAL PARK AVE 1601 S RIDGEWAY AVE 3155 W OGDEN AVE 1355 W OGDEN AVE 1484 S DRAKE AVE 4228 W TAYLOR ST 1634 S LAWNDALE AVE 4114 W ROOSEVELT RD 1333 S KOMENSKY AVE 1603 S CENTRAL PARK AVE 4035 W FIFTH AVE 1246 S KEELER AVE 4214 W FIFTH AVE 4216 S FULASKI RD 1618 S RIDGEWAY AVE 3501 W LEXINGTON ST 3956 W POLK ST 1449 S TRUMBULL AVE 3908 W GRENSHAW ST 4406 W 16TH ST 3517 W 12TH PL 1619 S HAMLIN AVE 1324 S KEDVALE AVE 801 S KARLOV AVE 1245 S KARLOV AVE 1245 S LAWNDALE AVE 4000 W TAYLOR ST | Owned by City | RS-3 RT-4 RT-4 RT-4 RT-4 RT-2 B3-2 B3-2 RT-4 M1-2 RT-4 B3-2 RT-4 RT-4 RT-4 RT-4 RT-4 RT-4 B3-2 RT-4 RT-4 RT-4 RT-4 B3-1 RT-4 RT-4 RT-4 RT-4 RT-4 RT-4 RT-4 RT-4 | 24 WEST GARFIELD PARK 24 NORTH LAWNDALE 24 NORTH LAWNDALE 24 NORTH LAWNDALE 24 EAST GARFIELD PARK 24 NORTH LAWNDALE 24 WEST GARFIELD PARK 24 NORTH LAWNDALE 25 NORTH LAWNDALE 26 NORTH LAWNDALE 26 NORTH LAWNDALE 27 NORTH LAWNDALE 27 NORTH LAWNDALE 27 NORTH LAWNDALE 28 NOR | Partially Verified Unverified Unverified Unverified Unverified Unverified Partially Verified Unverified Unverified Unverified Unverified | 2/8/1982 - 2/18/1986 - 6/8/1987 - 8/24/2004 - 10/14/1977 - 6/7/1979 - 1/6/1984 - 6/20/1978 - 9/4/1979 - |
| 16-13-320-007-0000 16-23-106-020-0000 16-13-413-028-0000 16-23-306-008-0000 16-23-306-008-0000 16-23-306-015-0000 16-13-404-005-0000 16-13-404-005-0000 16-13-416-022-0000 16-15-416-022-0000 16-15-417-00000 16-15-417-00000 16-15-417-00000 16-15-417-0000000 16-15-417-00000000000000000000000000000000000 | 1245 S MILLARD AVE 4042 W POLK ST 1623 S LAWNDALE AVE 1421 S TRUMBULL AVE 1649 S LAWNDALE AVE 1713 S CENTRAL PARK AVE 1601 S RIDGEWAY AVE 1355 W OGDEN AVE 1648 S DRAKE AVE 4228 W TAYLOR ST 1634 S LAWNDALE AVE 4114 W ROOSEVELT RD 1353 S KOMENSKY AVE 1603 S CENTRAL PARK AVE 4035 W FIFTH AVE 4214 W FIFTH AVE 4706 W FIFTH AVE 4716 W FIFTH AVE 1501 S LENTRAL PARK ST 1618 S RIDGEWAY AVE 1501 W LEXINGTON ST 1505 W FIFTH AVE 1501 W LEXINGTON ST 1505 W GRENSHAW ST 1449 S TRUMBULL AVE 1503 W GRENSHAW ST 1406 W 1617 ST 1517 W 12TH PL 1619 S HAMILIN AVE 1324 S KEDVALE AVE 801 S KARLOV AVE 1245 S KARLOV AVE 1245 S KARLOV AVE 1245 S KARLOV AVE 1245 S KARLOV AVE 1240 S W TAYLOR ST 1440 S DIGHT AVE 4714 W FIFTH AVE 4714 W FIFTH AVE 4714 W FIFTH AVE 4700 W TAYLOR ST 1440 S DRAKE AVE | Owned by City | RS-3 RT-4 RT-4 RT-4 RT-4 RT-4 RT-2 B3-2 RT-4 M1-2 RT-4 B3-2 RT-4 RT-4 RT-4 RT-4 RT-4 RT-4 RT-4 RT-4 | 24 WEST GARFIELD PARK 24 NORTH LAWNDALE 24 NORTH LAWNDALE 24 NORTH LAWNDALE 24 EAST GARFIELD PARK 24 NORTH LAWNDALE 24 WEST GARFIELD PARK 24 NORTH LAWNDALE 24 WEST GARFIELD PARK 24 NORTH LAWNDALE 24 WEST GARFIELD PARK 24 NORTH LAWNDALE 24 EAST GARFIELD PARK 24 NORTH LAWNDALE 24 PAST GARFIELD PARK 24 NORTH LAWNDALE 25 NORTH LAWNDALE 26 NORTH LAWNDALE 27 NORTH LAWNDALE 28 NORTH LAWNDALE 29 NORTH LAWNDALE 24 NORTH LAWNDALE 24 NORTH LAWNDALE 24 NORTH LAWNDALE 25 NORTH LAWNDALE 26 NORTH LAWNDALE 27 NORTH LAWNDALE 27 NORTH LAWNDALE 28 NORTH LAWNDALE 29 NORTH LAWNDALE 24 NORTH LAWNDALE | Partially Verified Unverified Unverified Partially Verified Partially Verified Unverified Partially Verified Unverified Partially Verified Partially Verified Unverified Unverified Unverified Unverified Unverified Partially Verified Unverified Unverified Unverified Partially Verified | 2/8/1982 - 2/18/1986 - 6/8/1987 - 8/24/2004 - 10/14/1977 - 6/7/1979 - 1/6/1984 - 6/20/1978 - 9/4/1979 - 5/27/1981 - |
| 16-13-320-007-0000 16-23-106-020-0000 16-23-306-008-0000 16-23-306-008-0000 16-23-306-015-0000 16-23-306-015-0000 16-23-305-041-0000 16-23-305-041-0000 16-23-305-041-0000 16-23-305-032-0000 16-15-416-022-0000 16-15-427-036-0000 16-15-427-036-0000 16-15-427-036-0000 16-15-427-036-0000 16-15-427-036-0000 16-15-427-036-0000 16-15-427-036-0000 16-15-427-036-0000 16-15-427-036-0000 16-15-427-036-0000 16-15-427-036-0000 16-15-312-035-0000 16-15-312-035-0000 16-15-312-035-0000 16-23-304-027-0000 16-23-304-027-0000 16-23-304-006-0000 16-23-304-006-0000 16-23-305-009-0000 16-23-105-009000 16-23-105-0090000 16-23-105-0090000 16-23-105-0090000 16-23-105-0090000 16-23-105-0090000 16-23-117-041-00000 16-23-105-0090000 16-23-117-041-00000 16-23-115-041-05-00000 16-23-115-041-05-00000 16-23-115-041-05-00000 16-23-115-041-05-00000 16-23-115-041-05-00000 16-23-115-041-05-00000 16-23-115-041-05-00000 16-23-115-041-05-00000 16-23-115-041-05-00000 16-23-115-041-05-00000 16-23-115-041-05-00000 16-23-115-041-05-00000 16-23-214-05-00000 16-23-214-05-00000 16-23-214-05-00000 16-23-214-05-00000 | 1245 S MILLARD AVE 4042 W POLK ST 1623 S LAWNDALE AVE 1621 S TRUMBULL AVE 1649 S LAWNDALE AVE 1601 S RIDGEWAY AVE 1315 SW OGDEN AVE 1601 S RIDGEWAY AVE 1355 W OGDEN AVE 1648 S DRAKE AVE 4228 W TAYLOR ST 1634 S LAWNDALE AVE 4114 W ROOSEVELT RD 1353 S KOMENSKY AVE 1603 S CENTRAL PARK AVE 4035 W FIFTH AVE 1246 S KEELER AVE 4214 W FIFTH AVE 814 S PULASKI RD 1618 S RIDGEWAY AVE 3501 W LEXINGTON ST 3956 W POLK ST 1449 S TRUMBULL AVE 3908 W GRENSHAW ST 4406 W 16TH ST 3517 W 12TH PL 1619 S HAMLIN AVE 1324 S KEDVALE AVE 801 S KARLOV AVE 1245 S KARLOV AVE 1245 S KARLOV AVE 4714 W FIFTH AVE 4000 W TAYLOR ST 1440 S DRAKE AVE 4136 W 16TH ST | Owned by City | RS-3 RT-4 RT-4 RT-4 RT-4 RT-4 B3-2 B3-2 RT-4 M1-2 RT-4 B3-2 RT-4 RT-4 RT-4 RT-4 RT-4 RT-4 RT-4 RT-4 | 24 WEST GARFIELD PARK 24 NORTH LAWNDALE 24 NORTH LAWNDALE 24 NORTH LAWNDALE 24 EAST GARFIELD PARK 24 NORTH LAWNDALE 24 WEST GARFIELD PARK 24 NORTH LAWNDALE 24 WEST GARFIELD PARK 24 NORTH LAWNDALE 24 WEST GARFIELD PARK 24 NORTH LAWNDALE | Partially Verified Unverified Unverified Unverified Partially Verified Unverified Partially Verified Unverified Partially Verified Partially Verified Unverified Partially Verified Partially Verified Partially Verified Partially Verified Partially Verified Partially Verified | 2/8/1982 - 2/18/1986 - 6/8/1987 - 8/24/2004 - 10/14/1977 - 6/7/1979 - 1/6/1984 - 6/20/1978 - 9/4/1979 - |
| 16-13-320-007-0000 16-23-106-020-0000 16-23-3106-020-0000 16-23-306-008-0000 16-23-306-008-0000 16-23-306-015-0000 16-23-306-015-0000 16-23-305-041-0000 16-23-305-041-0000 16-23-400-063-0000 16-15-416-022-0000 16-15-416-022-0000 16-15-417-010-0000 16-15-417-010-0000 16-15-412-010-0000 16-15-412-010-0000 16-15-412-010-0000 16-15-412-010-0000 16-15-412-010-0000 16-15-412-010-0000 16-15-412-010-0000 16-15-112-010-0000 16-15-112-010-0000 16-15-112-010-0000 16-15-112-010-0000 16-15-112-010-0000 16-15-112-010-0000 16-15-112-010-0000 16-15-112-010-0000 16-11-112-010-0000 16-113-112-010-0000 16-113-112-010-0000 16-113-112-010-0000 16-113-112-010-0000 16-113-112-010-0000 16-113-112-010-0000 16-113-112-010-0000 16-113-112-010-0000 16-113-112-010-0000 16-113-112-010-0000 16-113-112-010-0000 16-113-112-010-0000 16-113-112-010-0000 16-113-112-010-0000 16-113-112-010-0000 16-113-112-010-0000 16-113-112-010-0000 16-113-112-010-0000 16-113-112-010-0000 16-113-112-010-0000 16-113-112-010-0000 16-113-112-010-0000 16-113-112-010-0000 16-113-112-010-0000 16-113-112-010-0000 | 1245 S MILLARD AVE 4042 W POLK ST 1623 S LAWNDALE AVE 1421 S TRUMBULL AVE 1649 S LAWNDALE AVE 135 S CONTRAL PARK AVE 1601 S RIDGEWAY AVE 3155 W OGDEN AVE 1355 W OGDEN AVE 1484 S DRAKE AVE 4228 W TAYLOR ST 1634 S LAWNDALE AVE 4114 W ROOSEVELT RD 1333 S KOMENSKY AVE 1603 S CENTRAL PARK AVE 4035 W FIFTH AVE 1246 S KEELER AVE 4214 W FIFTH AVE 4214 W FIFTH AVE 814 S PULASKI RD 1618 S RIDGEWAY AVE 3501 W LEXINGTON ST 3956 W POLK ST 1449 S TRUMBULL AVE 3908 W GRENSHAW ST 4406 W 16TH ST 1349 S TRUMBULL AVE 1349 S TRUMBULL AVE 1349 S TRUMBULL AVE 1349 S TRUMBULL AVE 1361 S KARLOV AVE 1245 S KARLOV AVE 1245 S KARLOV AVE 1245 S LAWNDALE AVE 4000 W TAYLOR ST 1440 S DRAKE AVE 4136 W 16TH ST 1343 S DRAKE AVE 4136 W 16TH ST 1343 S PAKELER AVE | Owned by City | RS-3 RT-4 RT-4 RT-4 RT-4 RT-4 RT-2 B3-2 RT-4 M1-2 RT-4 B3-2 RT-4 RT-4 RT-4 RT-4 RT-4 RT-4 RT-4 RT-4 | 24 WEST GARFIELD PARK 24 NORTH LAWNDALE 24 NORTH LAWNDALE 24 NORTH LAWNDALE 24 EAST GARFIELD PARK 24 NORTH LAWNDALE 24 WEST GARFIELD PARK 24 NORTH LAWNDALE 24 WEST GARFIELD PARK 24 NORTH LAWNDALE 24 WEST GARFIELD PARK 24 NORTH LAWNDALE 24 EAST GARFIELD PARK 24 NORTH LAWNDALE 24 PAST GARFIELD PARK 24 NORTH LAWNDALE 25 NORTH LAWNDALE 26 NORTH LAWNDALE 27 NORTH LAWNDALE 28 NORTH LAWNDALE 29 NORTH LAWNDALE 24 NORTH LAWNDALE 24 NORTH LAWNDALE 24 NORTH LAWNDALE 25 NORTH LAWNDALE 26 NORTH LAWNDALE 27 NORTH LAWNDALE 27 NORTH LAWNDALE 28 NORTH LAWNDALE 29 NORTH LAWNDALE 24 NORTH LAWNDALE | Partially Verified Unverified Unverified Unverified Unverified Unverified Partially Verified Unverified Unverified Unverified Unverified Partially Verified | 2/8/1982 - 2/18/1986 - 6/8/1987 - 8/24/2004 - 10/14/1977 - 6/7/1979 - 1/6/1984 - 6/20/1978 - 9/4/1979 - 5/27/1981 - |
| 16-13-320-007-0000 16-23-106-020-0000 16-23-306-008-0000 16-23-306-008-0000 16-23-306-015-0000 16-23-306-015-0000 16-23-305-041-0000 16-23-305-041-0000 16-23-305-041-0000 16-23-305-032-0000 16-15-416-022-0000 16-15-427-036-0000 16-15-427-036-0000 16-15-427-036-0000 16-15-427-036-0000 16-15-427-036-0000 16-15-427-036-0000 16-15-427-036-0000 16-15-427-036-0000 16-15-427-036-0000 16-15-427-036-0000 16-15-427-036-0000 16-15-312-035-0000 16-15-312-035-0000 16-15-312-035-0000 16-23-304-027-0000 16-23-304-027-0000 16-23-304-006-0000 16-23-304-006-0000 16-23-305-009-0000 16-23-105-009000 16-23-105-0090000 16-23-105-0090000 16-23-105-0090000 16-23-105-0090000 16-23-105-0090000 16-23-117-041-00000 16-23-105-0090000 16-23-117-041-00000 16-23-115-041-05-00000 16-23-115-041-05-00000 16-23-115-041-05-00000 16-23-115-041-05-00000 16-23-115-041-05-00000 16-23-115-041-05-00000 16-23-115-041-05-00000 16-23-115-041-05-00000 16-23-115-041-05-00000 16-23-115-041-05-00000 16-23-115-041-05-00000 16-23-115-041-05-00000 16-23-214-05-00000 16-23-214-05-00000 16-23-214-05-00000 16-23-214-05-00000 | 1245 S MILLARD AVE 4042 W POLK ST 1623 S LAWNDALE AVE 1621 S TRUMBULL AVE 1649 S LAWNDALE AVE 1601 S RIDGEWAY AVE 1315 SW OGDEN AVE 1601 S RIDGEWAY AVE 1355 W OGDEN AVE 1648 S DRAKE AVE 4228 W TAYLOR ST 1634 S LAWNDALE AVE 4114 W ROOSEVELT RD 1353 S KOMENSKY AVE 1603 S CENTRAL PARK AVE 4035 W FIFTH AVE 1246 S KEELER AVE 4214 W FIFTH AVE 814 S PULASKI RD 1618 S RIDGEWAY AVE 3501 W LEXINGTON ST 3956 W POLK ST 1449 S TRUMBULL AVE 3908 W GRENSHAW ST 4406 W 16TH ST 3517 W 12TH PL 1619 S HAMLIN AVE 1324 S KEDVALE AVE 801 S KARLOV AVE 1245 S KARLOV AVE 1245 S KARLOV AVE 4714 W FIFTH AVE 4000 W TAYLOR ST 1440 S DRAKE AVE 4136 W 16TH ST | Owned by City | RS-3 RT-4 RT-4 RT-4 RT-4 RT-4 RT-2 B3-2 RT-4 M1-2 RT-4 B3-2 RT-4 RT-4 RT-4 RT-4 RT-4 RT-4 RT-4 RT-4 | 24 WEST GARFIELD PARK 24 NORTH LAWNDALE 24 WEST GARFIELD PARK 24 NORTH LAWNDALE | Partially Verified Unverified Unverified Unverified Partially Verified Unverified Partially Verified Unverified Partially Verified Partially Verified Unverified Partially Verified Partially Verified Partially Verified Partially Verified Partially Verified Partially Verified | 2/8/1982 - 2/18/1986 - 6/8/1987 - 8/24/2004 - 10/14/1977 - 6/7/1979 - 1/6/1984 - 6/20/1978 - 9/4/1979 - 5/27/1981 - |
| 16-13-320-007-0000 16-23-106-020-0000 16-13-413-028-0000 16-23-306-008-0000 16-23-306-008-0000 16-23-306-015-0000 16-13-404-005-0000 16-13-404-005-0000 16-13-410-003-0000 16-15-416-022-0000 16-15-417-00000 16-15-417-00000 16-15-417-00000 16-15-417-0000000 16-15-417-000000 16-15-417-00000000000000000000000000000000000 | 1245 S MILLARD AVE 4042 W POLK ST 1623 S LAWNDALE AVE 1621 S TRUMBULL AVE 1649 S LAWNDALE AVE 1713 S CENTRAL PARK AVE 1601 S RIDGEWAY AVE 1315 W OGDEN AVE 1648 S DRAKE AVE 4228 W TAYLOR ST 1634 S LAWNDALE AVE 4114 W ROOSEVELT RD 1353 S KOMENSKY AVE 1603 S CENTRAL PARK AVE 4035 W FIFTH AVE 4035 W FIFTH AVE 4214 W FIFTH AVE 4706 W FIFTH AVE 4314 S PULASKI RD 1618 S RIDGEWAY AVE 3501 W LEXINGTON ST 3956 W POLK ST 1449 S TRUMBULL AVE 3908 W GRENSHAW ST 4406 W 16TH ST 3517 W 12TH PL 1619 S HAMILIN AVE 801 S KARLOV AVE 1245 S KARLOV AVE 1245 S KARLOV AVE 1245 S KARLOV AVE 4004 W 15TH AVE 4000 W TAYLOR ST 1440 S DRAKE AVE 4136 W 16TH AVE 4000 W TAYLOR ST 1440 S DRAKE AVE 4136 W 16TH ST 1353 S KEELER AVE | Owned by City | RS-3 RT-4 RT-4 RT-4 RT-4 RT-4 RT-2 B3-2 RT-4 M1-2 RT-4 B3-2 RT-4 RT-4 RT-4 RT-4 RT-4 RT-4 RT-4 RT-4 | 24 WEST GARFIELD PARK 24 NORTH LAWNDALE 24 NORTH LAWNDALE 24 NORTH LAWNDALE 24 EAST GARFIELD PARK 24 NORTH LAWNDALE 24 WEST GARFIELD PARK 24 NORTH LAWNDALE 24 WEST GARFIELD PARK 24 NORTH LAWNDALE 24 WEST GARFIELD PARK 24 NORTH LAWNDALE 24 EAST GARFIELD PARK 24 NORTH LAWNDALE 24 PAST GARFIELD PARK 24 NORTH LAWNDALE | Partially Verified Unverified Unverified Partially Verified Partially Verified Unverified Partially Verified Unverified Partially Verified Unverified Partially Verified Unverified Unverified Unverified Unverified Partially Verified Unverified Partially Verified Unverified Partially Verified Unverified Partially Verified Partially Verified Partially Verified Partially Verified Partially Verified Partially Verified Unverified Partially Verified Partially Verified Partially Verified Partially Verified Partially Verified Partially Verified | 2/8/1982 - 2/18/1986 - 6/8/1987 - 8/24/2004 - 10/14/1977 - 6/7/1979 - 1/6/1984 - 6/20/1978 - 9/4/1979 - 5/27/1981 - |
| 16-13-320-007-0000 16-23-106-020-0000 16-23-306-020-0000 16-23-306-008-0000 16-23-306-015-0000 16-23-306-015-0000 16-23-305-041-0000 16-23-305-041-0000 16-23-305-041-0000 16-23-305-032-0000 16-15-416-022-0000 16-15-416-022-0000 16-15-427-036-0000 16-15-427-036-0000 16-15-427-036-0000 16-15-427-036-0000 16-15-427-036-0000 16-15-427-036-0000 16-15-427-036-0000 16-15-427-036-0000 16-15-427-036-0000 16-15-427-036-0000 16-15-427-036-0000 16-15-312-035-0000 16-15-312-035-0000 16-15-312-035-0000 16-23-304-027-0000 16-23-304-027-0000 16-23-304-006-0000 16-23-304-006-0000 16-23-304-006-0000 16-23-3105-009-0000 16-15-418-044-00000 16-23-212-034-00000 16-23-214-056-00000 16-23-214-056-00000 16-23-214-056-00000 16-23-214-056-00000 16-23-214-056-00000 16-23-214-056-00000 16-23-214-056-00000 16-23-214-056-00000 16-23-214-056-00000 16-23-214-056-00000 16-23-214-056-00000 16-23-214-056-00000 16-23-214-056-00000 16-23-214-056-00000 16-23-214-056-00000 16-23-214-056-00000 16-23-214-056-00000 16-23-214-056-00000 16-23-214-056-00000 16-23-214-056-00000 16-23-214-056-00000 16-23-214-056-00000 16-23-214-056-00000 16-23-214-056-00000 16-23-214-056-00000 16-23-214-056-00000 | 1245 S MILLARD AVE 4042 W POLK ST 1623 S LAWNDALE AVE 1621 S TRUMBULL AVE 1641 S TRUMBULL AVE 1649 S LAWNDALE AVE 1601 S RIDGEWAY AVE 1315 W OGDEN AVE 1664 S DRAKE AVE 4228 W TAYLOR ST 1634 S LAWNDALE AVE 4114 W ROOSEVELT RD 1353 S KOMENSKY AVE 1603 S CENTRAL PARK AVE 4035 W FIFTH AVE 1246 S KEELER AVE 4214 W FIFTH AVE 814 S PULASKI RD 1618 S RIDGEWAY AVE 3501 W LEXINGTON ST 3956 W POLK ST 1449 S TRUMBULL AVE 3908 W GRENSHAW ST 4406 W 16TH ST 517 W 12TH PL 1619 S HAMLIN AVE 1324 S KEDVALE AVE 801 S KARLOV AVE 1245 S KARLOV AVE 1255 S LAWNDALE AVE 4000 W TAYLOR ST 1440 S TRUMBULL AVE 4000 W TAYLOR ST 1440 S TRUMBUL AVE 4000 W TAYLOR ST 1440 S TRUMBUL AVE 4000 W TAYLOR ST 1440 S DRAKE AVE 4136 W 16TH ST 1353 S KEELER AVE 1243 S KEELER AVE | Owned by City | RS-3 RT-4 RT-4 RT-4 RT-4 RT-4 RT-4 RT-2 B3-2 RT-4 M1-2 RT-4 RT-4 RT-4 RT-4 RT-4 RT-4 B3-2 RT-4 RT-4 B3-2 RT-4 B3-2 RT-4 B3-2 RT-4 B3-2 RT-4 B3-1 RT-4 RT-4 RT-4 RT-4 RT-4 RT-4 RT-4 RT-4 | 24 WEST GARFIELD PARK 24 NORTH LAWNDALE 24 NORTH LAWNDALE 24 NORTH LAWNDALE 24 EAST GARFIELD PARK 24 NORTH LAWNDALE 24 WEST GARFIELD PARK 24 NORTH LAWNDALE 24 WEST GARFIELD PARK 24 NORTH LAWNDALE 24 WEST GARFIELD PARK 24 NORTH LAWNDALE 24 NORTH L | Partially Verified Partially Verified Partially Verified Partially Verified Unverified Partially Verified Partially Verified Partially Verified Partially Verified Unverified Unverified Partially Verified Partially Verified Partially Verified Unverified Unverified Unverified Partially Verified Partially Verified Partially Verified Unverified Unverified Unverified Unverified Unverified Unverified Partially Verified Unverified Partially Verified Unverified Partially Verified Unverified Unverified Partially Verified Unverified Partially Verified Partially Verified Partially Verified Unverified | 2/8/1982 - 2/18/1986 - 6/8/1987 - 8/24/2004 - 10/14/1977 - 6/7/1979 - 1/6/1984 - 6/20/1978 - 9/4/1979 - 5/27/1981 - 4/11/1972 - 10/18/1979 - 2/9/1977 - |
| 16-13-320-007-0000 16-23-106-020-0000 16-23-3106-020-0000 16-23-306-008-0000 16-23-306-008-0000 16-23-306-015-0000 16-23-306-015-0000 16-23-305-041-0000 16-23-305-041-0000 16-23-400-063-0000 16-15-416-022-0000 16-15-416-022-0000 16-15-417-010-0000 16-23-305-032-0000 16-15-412-010-0000 16-15-412-010-0000 16-15-412-010-0000 16-15-412-010-0000 16-15-412-010-0000 16-15-312-035-0000 16-15-414-047-0000 16-23-304-0000 16-15-312-035-0000 16-15-312-035-0000 16-15-414-047-0000 16-23-304-0000 16-23-310-0000 16-23-310-0000 16-23-310-0000 16-23-310-0000 16-23-310-0000 16-23-310-0000 16-23-211-010-0000 16-23-212-022-0000 16-23-212-022-0000 16-23-212-022-0000 16-23-212-022-0000 16-23-214-026-0000 16-22-212-022-0000 16-22-212-022-0000 16-22-212-022-0000 16-22-212-022-0000 16-22-212-022-0000 16-22-212-022-0000 16-22-212-022-0000 16-22-212-022-0000 16-22-212-022-0000 16-22-212-00000 16-22-212-00000 16-22-212-00000 | 1245 S MILLARD AVE 4042 W POLK ST 1623 S LAWNDALE AVE 1421 S TRUMBULL AVE 1649 S LAWNDALE AVE 135 S CONTRAL PARK AVE 1601 S RIDGEWAY AVE 3155 W OGDEN AVE 1355 W TANLOR ST 1634 S LAWNDALE AVE 4128 W TAYLOR ST 1634 S LAWNDALE AVE 4114 W ROOSEVELT RD 1333 S KOMENSKY AVE 1603 S CENTRAL PARK AVE 4035 W FIFTH AVE 1246 S KEELER AVE 4214 W FIFTH AVE 4706 W FIFTH AVE 814 S PULASKI RD 1618 S RIDGEWAY AVE 3501 W LEXINGTON ST 3956 W POLK ST 1449 S TRUMBULL AVE 3908 W GRENSHAW ST 4406 W 16TH ST 3517 W 12TH PL 1619 S HAMLIN AVE 1324 S KEDVALE AVE 801 S KARLOV AVE 1215 S LAWNDALE AVE 4000 W TAYLOR ST 1440 S DRAKE AVE 4136 W 16TH ST 1353 S KEELER AVE 4136 W 16TH ST 1353 S KEELER AVE 1222 S KEELER AVE 1222 S KEELER AVE 1232 S KEELER AVE 1232 S KEELER AVE 1233 W FLOURNOY ST 1317 S KARLOV AVE | Owned by City | RS-3 RT-4 RT-4 RT-4 RT-4 RT-4 RT-2 B3-2 RT-4 M1-2 RT-4 B3-2 RT-4 RT-4 RT-4 RT-4 RT-4 RT-4 RT-4 RT-4 | 24 WEST GARFIELD PARK 24 NORTH LAWNDALE 24 WEST GARFIELD PARK 24 NORTH LAWNDALE | Partially Verified Unverified Unverified Unverified Partially Verified Partially Verified Partially Verified Partially Verified Unverified Unverified Unverified Unverified Unverified Unverified Partially Verified Partially Verified Unverified Partially Verified Partially Verified Partially Verified Unverified Partially Verified | 2/8/1982 - 2/18/1986 - 6/8/1987 - 8/24/2004 - 10/14/1977 - 6/7/1979 - 1/6/1984 - 6/20/1978 - 9/4/1979 - 5/27/1981 - 4/11/1972 - 10/18/1979 - 2/9/1977 - |

| | | | | | | . / / |
|------------------------------------------|-------------------------------------------------|------------------------------------|--------------|----------------------------------------|------------------------------------------|-----------------------------------------|
| 16-23-110-028-0000 16-23-104-018-0000 | 1326 S INDEPENDENCE BLVD 3709 W ROOSEVELT RD | Owned by City - Owned by City - | RT-4 B3-2 | 24 NORTH LAWNDALE 24 NORTH LAWNDALE | Partially Verified Partially Verified | 1/14/1988 - 8/23/1977 - |
| 16-23-104-018-0000 | 1343 S KOMENSKY AVE | Owned by City - Owned by City - | RT-4 | 24 NORTH LAWNDALE | Partially Verified | 5/18/1972 - |
| 16-22-206-001-0000 | 4059 W ROOSEVELT RD | Owned by City - | C1-2 | 24 NORTH LAWNDALE | Unverified | |
| 16-23-403-027-0000 | 1612 S HOMAN AVE | Owned by City - | RT-4 | 24 NORTH LAWNDALE | Partially Verified | |
| 16-23-126-032-0000 | 1550 S RIDGEWAY AVE | Owned by City - | RT-4 | 24 NORTH LAWNDALE | Partially Verified | _ |
| 16-14-323-045-0000 | 3906 W GRENSHAW ST | Owned by City - | RT-4 | 24 NORTH LAWNDALE | Partially Verified | 12/23/1987 - |
| 16-14-328-005-0000 | 1147 S INDEPENDENCE BLVD | Owned by City - | RT-4 | 24 NORTH LAWNDALE | Partially Verified | 10/12/1982 - |
| 16-14-317-015-0000 | 3925 W ARTHINGTON ST | Owned by City - | RT-4 | 24 WEST GARFIELD PARK | Partially Verified | 3/1/1973 - |
| 16-15-412-002-0000 | 4061 W FIFTH AVE | Owned by City - | B1-1 | 24 WEST GARFIELD PARK | Partially Verified | 3/1/1973 - |
| 17-20-103-005-0000 | 1247 W ROOSEVELT RD | Owned by City - | PD 896 | 25 NEAR WEST SIDE | Unverified | |
| 17-30-120-027-0000 | 2590 S BLUE ISLAND AVE | Owned by City - | C1-3 | 25 LOWER WEST SIDE | Unverified | - |
| 17-21-336-010-0000 | 402 W CERMAK RD | Owned by City - | PMD 11 | 25 ARMOUR SQUARE | Unverified | |
| 17-20-324-027-0000 | 2002 S THROOP ST | Owned by City - | RT-4 | 25 LOWER WEST SIDE | Unverified | |
| 17-20-103-006-0000 | 1243 W ROOSEVELT RD | Owned by City - | PD 896 | 25 NEAR WEST SIDE | Unverified | - |
| 17-20-103-010-0000 | 1233 W ROOSEVELT RD | Owned by City - | PD 896 | 25 NEAR WEST SIDE | Unverified | - |
| 17-20-103-012-0000 | 1225 W ROOSEVELT RD | Owned by City - | PD 896 | 25 NEAR WEST SIDE | Unverified | - |
| 17-20-103-013-0000 | 1223 W ROOSEVELT RD | Owned by City - | PD 896 | 25 NEAR WEST SIDE | Unverified | - |
| 17-20-103-014-0000 | 1221 W ROOSEVELT RD | Owned by City - | PD 896 | 25 NEAR WEST SIDE | Unverified | |
| 17-19-414-050-0000 17-20-302-009-0000 | 1934 W CULLERTON ST | Owned by City Y | | 25 LOWER WEST SIDE | Partially Verified Partially Verified | - |
| 17-20-302-009-0000 | 1541 W 17TH ST 2120 S CANAL ST | Owned by City Y Owned by City - | PD 1208 | 25 LOWER WEST SIDE 25 ARMOUR SQUARE | Verified | 6/27/2005 - |
| 17-31-204-037-0000 | 3201 S WOOD ST | Owned by City - | M2-3 | 25 MCKINLEY PARK | Unverified | 0/2//2003 - |
| 17-21-309-016-0000 | 1616 S STEWART AVE | Owned by City - | PMD 11 | 25 NEAR WEST SIDE | Partially Verified | |
| 17-20-103-002-0000 | 1255 W ROOSEVELT RD | Owned by City - | PD 896 | 25 NEAR WEST SIDE | Unverified | _ |
| 17-20-313-001-0000 | 1803 S LOOMIS ST | Owned by City Y | C1-2 | 25 LOWER WEST SIDE | Partially Verified | _ |
| 17-28-104-016-0000 | 2218 S STEWART AVE | Owned by City - | RM-5 | 25 ARMOUR SQUARE | Unverified | |
| 17-21-317-029-0000 | 1903 S CANALPORT AVE | Owned by City - | C1-2 | 25 LOWER WEST SIDE | Unverified | _ |
| 17-21-336-023-0000 | 414 W CERMAK RD | Owned by City - | PMD 11 | 25 ARMOUR SQUARE | Unverified | _ |
| 17-20-103-001-0000 | 1257 W ROOSEVELT RD | Owned by City - | PD 896 | 25 NEAR WEST SIDE | Unverified | _ |
| 17-20-103-003-0000 | 1253 W ROOSEVELT RD | Owned by City - | PD 896 | 25 NEAR WEST SIDE | Unverified | _ |
| 17-20-313-003-0000 | 1809 S LOOMIS ST | Owned by City Y | C1-2 | 25 LOWER WEST SIDE | Partially Verified | |
| 17-30-120-025-0000 | 2594 S BLUE ISLAND AVE | Owned by City - | C1-3 | 25 LOWER WEST SIDE | Unverified | |
| 17-21-336-025-0000 | 412 W CERMAK RD | Owned by City - | PMD 11 | 25 ARMOUR SQUARE | Unverified | |
| 17-20-103-008-0000 | 1239 W ROOSEVELT RD | Owned by City - | PD 896 | 25 NEAR WEST SIDE | Unverified | |
| 17-30-120-028-0000 | 2588 S BLUE ISLAND AVE | Owned by City - | C1-3 | 25 LOWER WEST SIDE | Unverified | |
| 17-20-103-009-0000 | 1237 W ROOSEVELT RD | Owned by City - | PD 896 | 25 NEAR WEST SIDE | Unverified | |
| 17-20-103-007-0000 | 1241 W ROOSEVELT RD | Owned by City - | PD 896 | 25 NEAR WEST SIDE | Unverified | |
| 17-31-204-002-0000 | 3159 S WOOD ST | Owned by City - | M2-3 | 25 MCKINLEY PARK | Unverified | |
| 17-19-412-005-0000 | 1747 W 18TH PL | Owned by City - | RT-4 | 25 LOWER WEST SIDE | Unverified | |
| 17-20-103-011-0000 | 1231 W ROOSEVELT RD | Owned by City - | PD 896 | 25 NEAR WEST SIDE | Unverified | |
| 17-16-313-042-0000 | 848 S DESPLAINES ST | Owned by City - | DS-5 | 25 NEAR WEST SIDE | Unverified | |
| 17-29-308-007-0000 | 3031 S ASHLAND AVE | Owned by City - | PMD 11 | 25 LOWER WEST SIDE | Unverified | |
| 17-30-120-026-0000 | 2592 S BLUE ISLAND AVE | Owned by City - | C1-3 | 25 LOWER WEST SIDE | Unverified | - |
| 17-20-103-004-0000 | 1249 W ROOSEVELT RD | Owned by City - | PD 896 | 25 NEAR WEST SIDE | Partially Verified | |
| 17-20-124-021-0000 | 1412 S BLUE ISLAND AVE | Owned by City - | PD 896 | 25 NEAR WEST SIDE | Unverified | |
| 17-17-410-008-0000 | 1103 W VERNON PARK PL | Owned by City - | RT-4 | 25 NEAR WEST SIDE | Partially Verified | |
| 17-16-239-012-0000 | 520 S WELLS ST | Owned by City - | DX-12 | 25 LOOP | Unverified | |
| 17-20-124-020-0000 | 1249 S BLUE ISLAND AVE | Owned by City - | PD 188 | 25 NEAR WEST SIDE | Partially Verified | - |
| 17-16-239-014-0000 | 520 S WELLS ST | Owned by City - | DX-12 | 25 LOOP | Partially Verified | - |
| 17-16-239-015-0000 | 408 S WELLS ST | Owned by City - | DC-16 | 25 LOOP | Unverified | - |
| 17-16-239-013-0000 | 520 S WELLS ST | Owned by City - | DX-12 | 25 LOOP | Unverified | |
| 17-16-239-011-0000 | 520 S WELLS ST | Owned by City - | DX-12 | 25 LOOP | Partially Verified | |
| 17-30-126-001-0000 | 2423 S HOYNE AVE | Owned by City - | PMD 11 | 25 LOWER WEST SIDE | Partially Verified | |
| 17-17-418-012-0000 | 1079 W POLK ST | Owned by City - | RT-4 | 25 NEAR WEST SIDE | Partially Verified | |
| 13-35-231-025-0000 | 3502 W ARMITAGE AVE | Owned by City - | B3-1 | 26 LOGAN SQUARE | Unverified | |
| 16-02-129-003-0000 | 3732 W GRAND AVE | Owned by City - | C2-1 | 26 HUMBOLDT PARK | Unverified | |
| 16-01-402-011-0000 | 2537 W DIVISION ST 890 N SACRAMENTO BLVD | Owned by City - | B1-1 RS-3 | 26 WEST TOWN | Unverified Unverified | - |
| 16-01-318-009-0000 | | Owned by City - | RS-3 | 26 HUMBOLDT PARK | Verified | 12/5/1994 - |
| 16-02-210-012-0000 16-01-231-037-0000 | 3331 W LE MOYNE ST 2626 W DIVISION ST | Owned by City - Owned by City - | B1-1 | 26 HUMBOLDT PARK 26 WEST TOWN | Unverified | 12/5/1994 - |
| 16-02-408-033-0000 | 1142 N CHRISTIANA AVE | Owned by City - | RS-3 | 26 HUMBOLDT PARK | Unverified | |
| 16-01-402-017-0000 | 2521 W DIVISION ST | Owned by City - | B1-1 | 26 WEST TOWN | Unverified | _ |
| 16-01-413-041-0000 | 1024 N ROCKWELL ST | Owned by City - | RT-4 | 26 WEST TOWN | Verified | 9/27/1991 - |
| 16-03-220-037-0000 | 4306 W KAMERLING AVE | Owned by City - | RS-3 | 26 HUMBOLDT PARK | Unverified | |
| 16-02-408-034-0000 | 1138 N CHRISTIANA AVE | Owned by City - | RS-3 | 26 HUMBOLDT PARK | Unverified | |
| 16-01-402-018-0000 | 2519 W DIVISION ST | Owned by City - | B1-1 | 26 WEST TOWN | Unverified | |
| 17-07-113-010-0000 | 2341 W ERIE ST | Owned by City - | RS-3 | 26 WEST TOWN | Unverified | |
| 13-35-318-004-0000 | 1736 N RIDGEWAY AVE | Owned by City - | RS-3 | 26 HUMBOLDT PARK | Unverified | |
| 16-02-118-038-0000 | 3808 W GRAND AVE | Owned by City - | B3-1 | 26 HUMBOLDT PARK | Unverified | _ |
| 16-01-231-022-0000 | 1222 N ROCKWELL ST | Owned by City - | RS-3 | 26 WEST TOWN | Partially Verified | |
| 13-34-430-003-0000 | 1651 N KEYSTONE AVE | Owned by City - | RS-3 | 26 HUMBOLDT PARK | Unverified | |
| 16-02-105-008-0000 | 3724 W LE MOYNE ST | Owned by City - | RS-3 | 26 HUMBOLDT PARK | Partially Verified | |
| 13-35-320-048-0000 | 1702 N MONTICELLO AVE | Owned by City - | RS-3 | 26 HUMBOLDT PARK | Unverified | |
| 16-11-130-018-0000 | 409 N HAMLIN AVE | Owned by City - | RT-4 | 27 HUMBOLDT PARK | Unverified | |
| 16-11-211-005-0000 | 643 N TRUMBULL AVE | Owned by City - | RS-3 | 27 HUMBOLDT PARK | Unverified | |
| 16-11-214-004-0000 | 647 N SPAULDING AVE | Owned by City - | RS-3 | 27 HUMBOLDT PARK | Unverified | |
| 16-12-416-020-0000 | 2515 W LAKE ST | Owned by City - | PMD 4 | 27 NEAR WEST SIDE | Unverified | - |
| 16-11-210-004-0000 | 647 N ST LOUIS AVE | Owned by City - | RS-3 | 27 HUMBOLDT PARK | Unverified | |
| 16-11-211-023-0000 | 3416 W OHIO ST | Owned by City - | RS-3 | 27 HUMBOLDT PARK | Unverified | |
| 16-12-106-033-0000 | 3138 W FRANKLIN BLVD | Owned by City - | M1-2 | 27 HUMBOLDT PARK | Unverified | |
| 16-11-113-020-0000 | 625 N AVERS AVE | Owned by City - | RS-3 | 27 HUMBOLDT PARK | Unverified | - |
| 16-13-109-024-0000 | 2842 W WILCOX ST | Owned by City - | RT-4 | 27 EAST GARFIELD PARK | Unverified | - |
| 16-12-317-007-0000 | 3140 W MAYPOLE AVE | Owned by City - | C3-1 | 27 EAST GARFIELD PARK | Unverified | - |
| 16-12-317-014-0000 | 3119 W LAKE ST | Owned by City - | C3-1 | 27 EAST GARFIELD PARK | Unverified | |
| 16-02-321-013-0000 | 929 N HAMLIN AVE | Owned by City - | RS-3 | 27 HUMBOLDT PARK | Verified | 10/17/2014 - |
| 17-18-116-005-0000 | 2151 W ADAMS ST | Owned by City - | RM-5 RT-4 | 27 NEAR WEST SIDE | Unverified | 6/7/4004 |
| 16-11-116-005-0000 16-11-210-026-0000 | 645 N LAWNDALE AVE 640 N TRUMBULL AVE | Owned by City - Owned by City - | RI-4 RS-3 | 27 HUMBOLDT PARK 27 HUMBOLDT PARK | Verified Unverified | 6/7/1994 - |
| 16-11-210-026-0000 | 648 N RIDGEWAY AVE | Owned by City - | RS-3 RT-4 | 27 HUMBOLDT PARK 27 HUMBOLDT PARK | Unverified | - |
| 16-11-114-024-0000 | 435 N LAWNDALE AVE | Owned by City - | RT-4 | 27 HUMBOLDT PARK 27 HUMBOLDT PARK | Unverified | - |
| 16-11-132-010-0000 | 442 N LAWNDALE AVE | Owned by City - | RT-4 | 27 HUMBOLDT PARK 27 HUMBOLDT PARK | Verified | 6/6/2003 - |
| 16-11-131-034-0000 | 442 N LAWNDALE AVE 443 N LAWNDALE AVE | Owned by City - | RT-4 | 27 HUMBOLDT PARK 27 HUMBOLDT PARK | Partially Verified | 7/25/1980 - |
| 16-12-109-002-0000 | 3149 W FRANKLIN BLVD | Owned by City - | M1-2 | 27 HUMBOLDT PARK | Unverified | - 1/23/1300 |
| 16-11-121-037-0000 | 504 N HAMLIN AVE | Owned by City - | RT-4 | 27 HUMBOLDT PARK | Partially Verified | 5/11/1982 - |
| 16-11-123-029-0000 | 518 N LAWNDALE AVE | Owned by City - | RT-4 | 27 HUMBOLDT PARK | Partially Verified | 11/2/1985 - |
| 16-11-125-010-0000 | 533 N MONTICELLO AVE | Owned by City - | RM-5 | 27 HUMBOLDT PARK | Unverified | |
| 16-11-124-005-0000 | 3651 W OHIO ST | Owned by City - | RT-4 | 27 HUMBOLDT PARK | Unverified | - |
| 16-11-114-031-0000 | 632 N RIDGEWAY AVE | Owned by City - | RT-4 | 27 HUMBOLDT PARK | Partially Verified | 11/23/1981 - |
| 16-12-106-002-0000 | 543 N KEDZIE AVE | Owned by City - | B3-2 | 27 HUMBOLDT PARK | Unverified | |
| 16-11-113-024-0000 | 617 N AVERS AVE | Owned by City - | RS-3 | 27 HUMBOLDT PARK | Partially Verified | 6/12/1984 - |
| | | | | | | * * * * * * * * * * * * * * * * * * * * |

| 16-12-111-012-0000 | | | | | | |
|----------------------------------------------------------------------------------------------------------------------------------------------------------------------------------------------------------------------------------------------------------------------------------------------------------------------------------------------------------------------------------------------------------------------------------------------------------------------------------------------------------------------------------------------------------------------------------------------------------------------------------------------------------------------------------------------------------------------------------------------------------------------------------------------------------------------------------------------------------------------------------------------------------------------------------------------------------------------------------------------------------------------------|---------------------------------------------------------------------------------------------------------------------------------------------------------------------------------------------------------------------------------------------------------------------------------------------------------------------------------------------------------------------------------------------------------------------------------------------------------------------------------------------------------------------------------------------------------------------------------------------------------------------------------------------------------------------------------------------------------------------------------------------------------------------------------------------------------------------------------------------------------------------------------|-----------------------------------------------------------------------------------------------------------------------------------------------------------------------------------------------------------------------------------------------------------------------------------------------------------------------------------------------------------------------------------------------------------------------------------------------------------------------------------------------------------------------------------------------------------------------------------------------------------------------------------------------------------------------------------------------------------------------------------------------------------------------------------------------------------------------------------------------------------------------------------------------------------------------------------------------|-------------------------------------------------------------------------------------------------------------------------------------------------------------------|--------------------------------------------------------------------------------------------------------------------------------------------------------------------------------------------------------------------------------------------------------------------------------------------------------------------------------------------------------------------------------------------------------------------------------------------------------------------------------------------------------------------------------------------------------------------------------------------------------------------------------------------------------------------------------------------------------------------------------------------------------------------------------------------------------------------------------------------------------------------------------------------------------------------------------------------------------------------------------------------------------------------------------------------------------------------------------------------------------------------------------------------------------------------------------------------------------------------------------------------------------------------------------------------------------------------------------------------------------------------------------------------------------------------------------------------------------------------------------------------------------------------------------------------------------------------------------------------------------------------------------------------------------------------------------------------------------------------------------------------------------------------------------------------------------------------------------------------------------------------------------------------------------------------------------------------------------------------------------------------------------------------------------------------------------------------------------------------------------------------------------|------------------------------------------------------------------------------------------------------------------------------------------------------------------------------------------------------------------------------------------------------------------------------------------------------------------------------------------------------------------------------------------------------------------------------------------------------------------------------------------------------------------------------------------------------------------------------------------------------------------------------------------------------------------------------------------------|---------------------------------------------------------------|
| | 426 N WHIPPLE ST | Owned by City - | C1-2 | 27 HUMBOLDT PARK | Unverified | - |
| 16-12-111-015-0000 | 426 N WHIPPLE ST | Owned by City - | C1-2 | 27 HUMBOLDT PARK | Unverified | = = |
| 17-18-102-050-0000 | 2127 W MADISON ST | Owned by City Y | B1-3 | 27 NEAR WEST SIDE | Partially Verified | |
| 17-17-102-019-0000 | 15 S LAFLIN ST | Owned by City Y | C2-2 | 27 NEAR WEST SIDE | Partially Verified | |
| 17-17-102-030-0000 | 1442 W MONROE ST | Owned by City Y | C2-2 | 27 NEAR WEST SIDE | Partially Verified | = = |
| 17-17-102-004-0000 | 1453 W MADISON ST | Owned by City Y | C2-2 | 27 NEAR WEST SIDE | Partially Verified | |
| 16-13-108-004-0000 | 2959 W FIFTH AVE | Owned by City - | C1-2 | 27 EAST GARFIELD PARK | Verified | 4/5/1972 - |
| 16-02-417-047-0000 | 900 N TRUMBULL AVE | Owned by City - | RS-3 | 27 HUMBOLDT PARK | Unverified | |
| 16-12-320-010-0000 | 3007 W LAKE ST | Owned by City - | M1-2 | 27 EAST GARFIELD PARK | Verified | 2/13/2001 - |
| 16-12-421-063-0000 | 2757 W WASHINGTON BLVD | Owned by City - | RT-4 | 27 EAST GARFIELD PARK | Verified | 3/4/1999 - |
| 16-12-323-022-0000 | 2824 W WASHINGTON BLVD | Owned by City - | RT-4 | 27 EAST GARFIELD PARK | Verified | 1/30/1975 - |
| 16-13-202-005-0000 | 2553 W MADISON ST | Owned by City - | C1-2 | 27 NEAR WEST SIDE | Unverified | - |
| 16-12-322-008-0000 | 2833 W LAKE ST | Owned by City - | M1-2 | 27 EAST GARFIELD PARK | Unverified | _ |
| 16-12-322-009-0000 | 123 N FRANCISCO AVE | Owned by City - | RT-4 | 27 EAST GARFIELD PARK | Unverified | |
| 16-12-419-010-0000 | 2557 W MAYPOLE AVE | Owned by City - | M1-1 | 27 NEAR WEST SIDE | Unverified | |
| 16-13-209-010-0000 | 2637 W WILCOX ST | Owned by City - | M1-2 | 27 EAST GARFIELD PARK | Unverified | |
| 16-13-209-017-0000 | 2515 W WILCOX ST | Owned by City - | RM-5 | 27 NEAR WEST SIDE | Unverified | |
| 16-12-312-018-0000 | 3126 W LAKE ST | Owned by City - | M1-3 | 27 EAST GARFIELD PARK | Unverified | |
| 16-12-416-033-0000 | 2552 W MAYPOLE AVE | Owned by City - | PMD 4 | 27 NEAR WEST SIDE | Unverified | |
| 16-12-416-005-0000 | 2561 W LAKE ST | Owned by City - | PMD 4 | 27 NEAR WEST SIDE | Unverified | |
| | 2503 W LAKE ST | Owned by City - | PMD 4 | 27 NEAR WEST SIDE | Unverified | |
| 16-12-416-024-0000 | | | | | | - |
| 16-12-416-039-0000 | 2532 W MAYPOLE AVE 2731 W LAKE ST | Owned by City - | PMD 4 | 27 NEAR WEST SIDE | Unverified | - |
| 16-12-415-010-0000 16-13-216-005-0000 | 2749 W JACKSON BLVD | Owned by City - Owned by City - | M1-2 RT-4 | 27 EAST GARFIELD PARK 27 EAST GARFIELD PARK | Unverified Partially Verified | 8/6/1980 - |
| | | | | | | |
| 16-12-106-035-0000 | 3134 W FRANKLIN BLVD | Owned by city | M1-2 | 27 HUMBOLDT PARK | Partially Verified | 7/20/1982 - |
| 16-11-122-025-0000 | 550 N RIDGEWAY AVE | Owned by City - | RT-4 | 27 HUMBOLDT PARK | Partially Verified | 9/26/1973 - |
| 16-11-115-004-0000 | 631 N RIDGEWAY AVE | Owned by City - | RT-4 | 27 HUMBOLDT PARK | Verified | 10/17/1973 - |
| 16-13-201-001-0000 | 2671 W MADISON ST | Owned by City - | RM-5 | 27 EAST GARFIELD PARK | Partially Verified | 10/22/1998 - |
| 16-11-227-008-0000 | 3401 W FRANKLIN BLVD | Owned by City - | RM-5 | 27 HUMBOLDT PARK | Unverified | - |
| 16-13-209-037-0000 | 2612 W ADAMS ST | Owned by City - | PD 843 | 27 EAST GARFIELD PARK | Unverified | - |
| 16-11-203-008-0000 | 729 N TRUMBULL AVE | Owned by City - | RS-3 | 27 HUMBOLDT PARK | Unverified | - |
| 16-12-416-007-0000 | 2557 W LAKE ST | Owned by City - | PMD 4 | 27 NEAR WEST SIDE | Unverified | - |
| 16-12-416-013-0000 | 2539 W LAKE ST | Owned by City - | PMD 4 | 27 NEAR WEST SIDE | Unverified | - |
| 16-12-416-017-0000 | 2521 W LAKE ST | Owned by City - | PMD 4 | 27 NEAR WEST SIDE | Unverified | - |
| 16-11-207-012-0000 | 718 N KEDZIE AVE | Owned by City Y | RS-3 | 27 HUMBOLDT PARK | Unverified | - |
| 17-07-327-009-0000 | 2023 W WASHINGTON BLVD | Owned by City - | RT-4 | 27 NEAR WEST SIDE | Verified | 7/11/2001 - |
| 17-18-113-029-0000 | 208 S OAKLEY BLVD | Owned by City - | RM-5 | 27 NEAR WEST SIDE | Verified | 6/15/1989 - |
| 16-12-317-004-0000 | 127 N KEDZIE AVE | Owned by City - | C3-1 | 27 EAST GARFIELD PARK | Unverified | |
| 16-11-210-028-0000 | 636 N TRUMBULL AVE | Owned by City - | RS-3 | 27 HUMBOLDT PARK | Unverified | |
| 16-11-116-006-0000 | 643 N LAWNDALE AVE | Owned by City - | RT-4 | 27 HUMBOLDT PARK | Unverified | - |
| 16-11-124-025-0000 | 503 N LAWNDALE AVE | Owned by City - | RT-4 | 27 HUMBOLDT PARK | Unverified | - |
| 16-11-124-024-0000 | 507 N LAWNDALE AVE | Owned by City - | RT-4 | 27 HUMBOLDT PARK | Unverified | _ |
| 16-11-105-004-0000 | 3717 W CHICAGO AVE | Owned by City - | B3-2 | 27 HUMBOLDT PARK | Unverified | _ |
| 16-11-213-014-0000 | 625 N CHRISTIANA AVE | Owned by City - | RS-3 | 27 HUMBOLDT PARK | Unverified | _ |
| 16-11-116-020-0000 | 3654 W OHIO ST | Owned by City - | RT-4 | 27 HUMBOLDT PARK | Unverified | _ |
| 16-11-116-016-0000 | 613 N LAWNDALE AVE | Owned by City - | RT-4 | 27 HUMBOLDT PARK | Unverified | |
| 16-11-115-005-0000 | 629 N RIDGEWAY AVE | Owned by City - | RT-4 | 27 HUMBOLDT PARK | Unverified | |
| 16-12-111-013-0000 | 426 N WHIPPLE ST | Owned by City - | C1-2 | 27 HUMBOLDT PARK | Unverified | |
| 16-12-111-016-0000 | 426 N WHIPPLE ST | Owned by City - | C1-2 | 27 HUMBOLDT PARK | Unverified | |
| 16-12-306-023-0000 | 318 N FRANCISCO AVE | Owned by City - | PMD 4 | 27 EAST GARFIELD PARK | Unverified | |
| 17-07-329-038-0000 | 2214 W MADISON ST | | B1-3 | 27 NEAR WEST SIDE | Partially Verified | |
| | | | | | | - |
| 17-07-327-048-0000 | 49 N HOYNE AVE | Owned by City Y | B3-1 | 27 NEAR WEST SIDE | Partially Verified | - |
| 17-17-102-003-0000 | 1449 W MADISON ST | Owned by City Y | C2-2 | 27 NEAR WEST SIDE | Partially Verified | |
| 17-18-103-024-0000 | 9 S HOYNE AVE | Owned by City - | B1-3 | 27 NEAR WEST SIDE | Verified | 11/20/1989 - |
| 17-05-313-016-0000 | 1247 W CORTEZ ST | Owned by City - | PMD 2 | 27 WEST TOWN | Unverified | - |
| 17-04-415-015-0000 | 1044 N ORLEANS ST | Owned by City Y | RT-4 | 27 NEAR NORTH SIDE | Partially Verified | = = |
| 16-02-403-001-0000 | 3523 W GRAND AVE | Owned by City - | B3-1 | 27 HUMBOLDT PARK | Unverified | - |
| 17-18-113-069-0000 | 2332 W JACKSON BLVD | Owned by City - | RM-5 | 27 NEAR WEST SIDE | Verified | 6/15/1992 - |
| 16-13-201-005-0000 | 2643 W MADISON ST | Owned by City - | RM-5 | 27 EAST GARFIELD PARK | Unverified | = = |
| 16-13-201-007-0000 | 2617 W MADISON ST | Owned by City - | RM-5 | 27 EAST GARFIELD PARK | Unverified | = = |
| 16-12-426-028-0000 | 2632 W MADISON ST | Owned by City - | C2-2 | 27 EAST GARFIELD PARK | Unverified | = = |
| 16-13-103-038-0000 | 2916 W FIFTH AVE | Owned by City - | C1-2 | 27 EAST GARFIELD PARK | Unverified | - |
| 17-17-107-027-0000 | 1434 W ADAMS ST | Owned by City - | PD 103 | 27 NEAR WEST SIDE | Unverified | = = |
| 16-13-201-018-0000 | 2616 W MONROE ST | Owned by City - | RM-5 | 27 EAST GARFIELD PARK | Unverified | |
| 16-12-322-004-0000 | 2849 W LAKE ST | Owned by City - | | | | - |
| 16-13-105-004-0000 | | Owned by City | M1-2 | 27 EAST GARFIELD PARK | Unverified | |
| | 2847 W MADISON ST | Owned by City - | M1-2 C1-2 | | Unverified | |
| 17-07-319-017-0000 | | | | 27 EAST GARFIELD PARK | | |
| | 2847 W MADISON ST | Owned by City - | C1-2 | 27 EAST GARFIELD PARK 27 EAST GARFIELD PARK | Unverified | |
| 17-07-319-017-0000 | 2847 W MADISON ST 2001 W LAKE ST | Owned by City - Owned by City - | C1-2 C1-2 | 27 EAST GARFIELD PARK 27 EAST GARFIELD PARK 27 NEAR WEST SIDE | Unverified Unverified | |
| 17-07-319-017-0000 16-12-427-028-0000 | 2847 W MADISON ST 2001 W LAKE ST 2618 W MADISON ST | Owned by City - Owned by City - Owned by City - | C1-2 C1-2 C2-2 | 27 EAST GARFIELD PARK 27 EAST GARFIELD PARK 27 NEAR WEST SIDE 27 NEAR WEST SIDE | Unverified Unverified Unverified Unverified Unverified | |
| 17-07-319-017-0000 16-12-427-028-0000 16-12-427-054-0000 | 2847 W MADISON ST 2001 W LAKE ST 2618 W MADISON ST 22 N CAMPBELL AVE | Owned by City - Owned by City - Owned by City - Owned by City - | C1-2 C1-2 C2-2 M1-1 | 27 EAST GARFIELD PARK 27 EAST GARFIELD PARK 27 NEAR WEST SIDE 27 NEAR WEST SIDE 27 NEAR WEST SIDE | Unverified Unverified Unverified Unverified | |
| 17-07-319-017-0000 16-12-427-028-0000 16-12-427-054-0000 16-12-427-062-0000 | 2847 W MADISON ST 2001 W LAKE ST 2618 W MADISON ST 22 N CAMPBELL AVE 2547 W WARREN BLVD | Owned by City - | C1-2 C1-2 C2-2 M1-1 RT-4 | 27 EAST GARFIELD PARK 27 EAST GARFIELD PARK 27 NEAR WEST SIDE 27 EAST GARFIELD PARK 27 EAST GARFIELD PARK | Unverified Unverified Unverified Unverified Unverified | |
| 17-07-319-017-0000 16-12-427-028-0000 16-12-427-054-0000 16-12-427-062-0000 16-13-205-027-0000 | 2847 W MADISON ST 2001 W LAKE ST 2618 W MADISON ST 22 N CAMPBELL AVE 2547 W WARREN BLVD 2634 W WILCOX ST 2654 W ADAMS ST 139 N MOZART ST | Owned by City | C1-2 C1-2 C2-2 M1-1 RT-4 M1-2 M1-2 M1-2 | 27 EAST GARFIELD PARK 27 EAST GARFIELD PARK 27 NEAR WEST SIDE 27 EAST GARFIELD PARK | Unverified Unverified Unverified Unverified Unverified Unverified Unverified Unverified | |
| 17-07-319-017-0000 16-12-427-028-0000 16-12-427-054-0000 16-12-427-062-0000 16-13-205-027-0000 16-13-209-021-0000 | 2847 W MADISON ST 2001 W LAKE ST 2618 W MADISON ST 22 N CAMPBELL AVE 2547 W WARREN BLVD 2634 W WILCOX ST 2654 W ADAMS ST | Owned by City - | C1-2 C1-2 C2-2 M1-1 RT-4 M1-2 M1-2 | 27 EAST GARFIELD PARK 27 EAST GARFIELD PARK 27 NEAR WEST SIDE 27 EAST GARFIELD PARK 27 EAST GARFIELD PARK | Unverified Unverified Unverified Unverified Unverified Unverified Unverified | |
| 12-07-319-017-0000 16-12-427-028-0000 16-12-427-054-0000 16-12-427-062-0000 16-13-205-027-0000 16-13-205-027-0000 16-12-323-001-0000 16-12-323-005-0000 16-12-312-019-0000 | 2847 W MADISON ST 2001 W LAKE ST 2618 W MADISON ST 22 N CAMPBELL AVE 2547 W WARREN BLVD 2634 W WILCON ST 2654 W ADAMS ST 139 N MOZART ST 131 N MOZART ST 3124 W LAKE ST | Owned by City - | C1-2 C1-2 C2-2 M1-1 RT-4 M1-2 M1-2 M1-2 M1-2 RT-4 | 27 EAST GARFIELD PARK 27 EAST GARFIELD PARK 27 NEAR WEST SIDE 27 EAST GARFIELD PARK | Unverified | |
| 17-07-319-017-0000 16-12-427-028-0000 16-12-427-054-0000 16-12-427-062-0000 16-13-205-027-0000 16-13-209-021-0000 16-12-323-001-0000 16-12-323-001-0000 | 2847 W MADISON ST 2001 W LAKE ST 2618 W MADISON ST 22 N CAMPBELL AVE 2547 W WARREN BLVD 2634 W WILCOX ST 2654 W ADAMS ST 139 N MOZART ST 131 N MOZART ST | Owned by City - | C1-2 C1-2 C2-2 M1-1 RT-4 M1-2 M1-2 M1-2 M1-2 | 27 EAST GARFIELD PARK 27 EAST GARFIELD PARK 27 NEAR WEST SIDE 27 NEAR WEST SIDE 27 NEAR WEST SIDE 27 NEAR WEST SIDE 27 EAST GARFIELD PARK | Unverified | |
| 12-07-319-017-0000 16-12-427-028-0000 16-12-427-054-0000 16-12-427-062-0000 16-13-205-027-0000 16-13-205-027-0000 16-12-323-001-0000 16-12-323-005-0000 16-12-312-019-0000 | 2847 W MADISON ST 2001 W LAKE ST 2618 W MADISON ST 22 N CAMPBELL AVE 2547 W WARREN BLVD 2634 W WILCON ST 2654 W ADAMS ST 139 N MOZART ST 131 N MOZART ST 3124 W LAKE ST | Owned by City - | C1-2 C1-2 C2-2 M1-1 RT-4 M1-2 M1-2 M1-2 M1-2 RT-4 | 27 EAST GARFIELD PARK 27 EAST GARFIELD PARK 27 NEAR WEST SIDE 27 EAST GARFIELD PARK | Unverified | |
| 17-07-319-017-0000 16-12-427-028-0000 16-12-427-054-0000 16-13-205-027-0000 16-13-205-027-0000 16-13-230-021-0000 16-12-323-001-0000 16-12-323-005-0000 16-12-312-036-0000 16-12-312-036-0000 | 2847 W MADISON ST 2001 W LAKE ST 2618 W MADISON ST 22 N CAMPBELL AVE 2547 W WARREN BLVD 2634 W WILCOX ST 2654 W ADAMS ST 139 N MOZART ST 131 N MOZART ST 3124 W LAKE ST 218 N ALBANY AVE | Owned by City | C1-2 C1-2 C2-2 M1-1 RT-4 M1-2 M1-2 M1-2 RT-4 RT-4 | 27 EAST GARFIELD PARK 27 EAST GARFIELD PARK 27 NEAR WEST SIDE 27 NEAR WEST SIDE 27 NEAR WEST SIDE 27 NEAR WEST SIDE 27 EAST GARFIELD PARK | Unverified | |
| 17-07-319-017-0000 16-12-427-028-0000 16-12-427-054-0000 16-13-205-027-0000 16-13-205-027-0000 16-13-235-001-0000 16-12-323-001-0000 16-12-312-019-0000 16-12-312-019-0000 16-13-138-012-0000 | 2847 W MADISON ST 2001 W LAKE ST 2618 W MADISON ST 22 N CAMPBELL AVE 2547 W WARREN BLVD 2634 W WILCOX ST 2654 W ADAMS ST 139 N MOZART ST 131 N MOZART ST 3124 W LAKE ST 218 N ALBANY AVE 2939 W FIFTH AVE | Owned by City - | C1-2 C1-2 C2-2 M1-1 RT-4 M1-2 M1-2 M1-2 M1-2 RT-4 RT-4 | 27 EAST GARFIELD PARK 27 EAST GARFIELD PARK 27 NEAR WEST SIDE 27 EAST GARFIELD PARK | Unverified | |
| 12-07-319-017-0000 16-12-427-028-0000 16-12-427-054-0000 16-12-427-062-0000 16-13-205-027-0000 16-13-329-021-0000 16-12-323-001-0000 16-12-312-019-0000 16-12-312-019-0000 16-13-312-019-0000 16-13-3108-012-0000 16-13-3108-012-0000 | 2847 W MADISON ST 2001 W LAKE ST 2618 W MADISON ST 22 N CAMPBELL AVE 2547 W WARREN BLVD 2634 W WILCON ST 2654 W ADAMS ST 139 N MOZART ST 131 N MOZART ST 3124 W LAKE ST 218 N ALBANY AVE 2393 W FIFTH AVE 2534 W WASHINGTON BLVD | Owned by City - | C1-2 C1-2 C2-2 M1-1 RT-4 M1-2 M1-2 M1-2 RT-4 RT-4 C1-2 M1-1 | 27 EAST GARFIELD PARK 27 EAST GARRIELD PARK 27 NEAR WEST SIDE 27 EAST GARFIELD PARK 27 NEAR WEST SIDE | Unverified | |
| 17-07-319-017-0000 16-12-427-028-0000 16-12-427-054-0000 16-13-205-027-0000 16-13-205-027-0000 16-13-233-001-0000 16-12-323-005-0000 16-12-312-036-0000 16-13-108-012-0000 16-13-108-012-0000 16-13-1108-012-0000 16-13-116-008-0000 | 2847 W MADISON ST 2001 W LAKE ST 2618 W MADISON ST 22 N CAMPBELL AVE 2547 W WARREN BLVD 2634 W WILCOX ST 2654 W ADAMS ST 139 N MOZART ST 131 N MOZART ST 3124 W LAKE ST 218 N ALBANY AVE 2939 W FIFTH AVE 2534 W WASHINGTON BLVD 2943 W ADAMS ST | Owned by City | C1-2 C1-2 C2-2 M1-1 RT-4 M1-2 M1-2 M1-2 RT-4 RT-4 C1-2 M1-1 RT-4 | 27 EAST GARFIELD PARK 27 EAST GARRIELD PARK 27 NEAR WEST SIDE 27 EAST GARFIELD PARK 27 NEAR WEST SIDE 27 EAST GARFIELD PARK | Unverified | |
| 17-07-319-017-0000 16-12-427-028-0000 16-12-427-054-0000 16-13-205-027-0000 16-13-205-027-0000 16-13-325-001-0000 16-12-323-001-0000 16-12-312-019-0000 16-12-312-019-0000 16-12-312-036-0000 16-13-108-012-0000 16-13-108-012-0000 16-13-108-012-0000 16-13-108-01000000000000000000000000000000 | 2847 W MADISON ST 2001 W LAKE ST 2618 W MADISON ST 22 N CAMPBELL AVE 2547 W WARREN BLVD 2634 W WILCOX ST 2654 W ADAMS ST 139 N MOZART ST 131 N MOZART ST 3124 W LAKE ST 218 N ALBANY AVE 2534 W FIFTH AVE 2534 W WASHINGTON BLVD 2943 W ADAMS ST 2536 W MAYPOLE AVE | Owned by City - | C1-2 C1-2 C1-2 C1-2 M1-1 RT-4 M1-2 M1-2 M1-2 M1-2 RT-4 RT-4 C1-2 M1-1 RT-4 PMD 4 | 27 EAST GARFIELD PARK 27 EAST GARFIELD PARK 27 NEAR WEST SIDE 27 EAST GARFIELD PARK 27 NEAR WEST SIDE 27 EAST GARFIELD PARK 27 NEAR WEST SIDE | Unverified | |
| 12-07-319-017-0000 16-12-427-028-0000 16-12-427-054-0000 16-12-427-062-0000 16-13-205-027-0000 16-13-205-027-0000 16-12-323-001-0000 16-12-312-019-0000 16-12-312-019-0000 16-12-312-019-0000 16-13-316-0000 16-13-316-0000 16-13-316-008-0000 16-13-316-008-0000 16-13-316-008-0000 16-12-310-00000 16-12-310-00000 16-12-310-00000000000000000000000000000000 | 2847 W MADISON ST 2001 W LAKE ST 2618 W MADISON ST 22 N CAMPBELL AVE 2547 W WARREN BLVD 2634 W WILCON ST 2654 W ADAMS ST 139 N MOZART ST 131 N MOZART ST 131 N AUGART ST 218 N ALBANY AVE 2939 W FIFTH AVE 2534 W WASHINGTON BLVD 2943 W ADAMS ST 2536 W MAYPOLE AVE 2934 W MADISON ST | Owned by City - | C1-2 C1-2 C2-2 M1-1 RT-4 M1-2 M1-2 M1-2 RT-4 RT-4 C1-2 M1-1 RT-4 PMD 4 | 27 EAST GARFIELD PARK 27 EAST GARRIELD PARK 27 NEAR WEST SIDE 27 EAST GARRIELD PARK 27 NEAR WEST SIDE 27 EAST GARRIELD PARK 28 NEAR WEST SIDE 27 EAST GARRIELD PARK 28 NEAR WEST SIDE 27 EAST GARRIELD PARK 28 NEAR WEST SIDE 27 EAST GARRIELD PARK | Unverified | 2/18/1986 |
| 17-07-319-017-0000 16-12-427-028-0000 16-12-427-054-0000 16-13-205-027-0000 16-13-205-027-0000 16-13-235-001-0000 16-12-323-001-0000 16-12-323-005-0000 16-12-312-019-0000 16-13-312-036-0000 16-13-3108-012-0000 16-13-316-008-0000 16-12-416-038-0000 16-12-330-035-0000 16-12-330-035-0000 16-12-416-038-0000 16-12-416-038-0000 16-12-416-038-0000 16-12-416-010-0000 | 2847 W MADISON ST 2001 W LAKE ST 2618 W MADISON ST 22 N CAMPBELL AVE 2547 W WARREN BLVD 2634 W WILCOX ST 2654 W ADAMS ST 139 N MOZART ST 131 N MOZART ST 3124 W LAKE ST 218 N ALBANY AVE 2534 W WASHINGTON BLVD 2943 W ADAMS ST 2536 W MAYPOLE AVE 2939 W MADISON ST 2932 W MADISON ST 2932 W MADISON ST 2536 W LAKE ST | Owned by City - | C1-2 C1-2 C2-2 M1-1 RT-4 M1-2 M1-2 M1-2 RT-4 RT-4 RT-4 C1-2 M1-1 RT-4 PMD 4 C1-2 C1-2 | 27 EAST GARFIELD PARK 27 EAST GARRIELD PARK 27 NEAR WEST SIDE 27 EAST GARFIELD PARK 27 NEAR WEST SIDE 27 EAST GARFIELD PARK 27 NEAR GARFIELD PARK 27 EAST GARFIELD PARK | Unverified | |
| 17-07-319-017-0000 16-12-427-028-0000 16-12-427-054-0000 16-13-209-027-0000 16-13-209-027-0000 16-13-239-021-0000 16-12-323-005-0000 16-12-332-005-0000 16-12-312-036-0000 16-13-108-012-0000 16-13-116-008-0000 16-13-116-008-0000 16-13-310-35-0000 16-13-310-35-0000 16-12-313-035-0000 | 2847 W MADISON ST 2001 W LAKE ST 2618 W MADISON ST 22 N CAMPBELL AVE 2547 W WARREN BLVD 2634 W WILCOX ST 2654 W ADAMS ST 139 N MOZART ST 131 N MOZART ST 3124 W LAKE ST 218 N ALBANY AVE 2939 W FIFTH AVE 2534 W WASHINGTON BLVD 2943 W ADAMS ST 2536 W MAYPOLE AVE 2934 W MADISON ST 2932 W MADISON ST | Owned by City - | C1-2 C1-2 C2-2 M1-1 RT-4 M1-2 M1-2 M1-2 RT-4 RT-4 C1-2 M1-1 RT-4 C1-2 C1-2 C1-2 PMD 4 | 27 EAST GARFIELD PARK 27 EAST GARFIELD PARK 27 NEAR WEST SIDE 27 EAST GARFIELD PARK 27 NEAR WEST SIDE 27 EAST GARFIELD PARK 27 NEAR WEST SIDE 27 EAST GARFIELD PARK 27 NEAR WEST SIDE 27 EAST GARFIELD PARK 27 NEAR WEST SIDE | Unverified | |
| 12-07-319-017-0000 16-12-427-028-0000 16-12-427-054-0000 16-12-427-062-0000 16-13-205-027-0000 16-13-205-027-0000 16-13-323-001-0000 16-12-312-019-0000 16-12-312-019-0000 16-13-316-008-0000 16-13-316-008-0000 16-13-316-008-0000 16-12-330-035-0000 16-12-330-035-0000 16-12-330-035-0000 16-12-330-035-0000 16-12-330-035-0000 16-12-310-00000 16-13-216-008-0000 | 2847 W MADISON ST 2001 W LAKE ST 2618 W MADISON ST 22 N CAMPBELL AVE 2547 W WARREN BLVD 2634 W WILCON ST 2654 W ADAMS ST 139 N MOZART ST 131 N MOZART ST 131 N MOZART ST 218 N ALBANY AVE 2939 W FIFTH AVE 2534 W WASHINGTON BLVD 2943 W ADAMS ST 2536 W MAYPOLE AVE 2934 W MADISON ST 2932 W MADISON ST 2549 W LAKE ST 2541 W JACKSON BLVD | Owned by City - | C1-2 C1-2 C2-2 M1-1 RT-4 M1-2 M1-2 M1-2 RT-4 RT-4 C1-2 M1-1 RT-4 PMD 4 C1-2 C1-2 PMD 4 RT-4 | 27 EAST GARFIELD PARK 27 EAST GARRIELD PARK 27 NEAR WEST SIDE 27 EAST GARFIELD PARK 27 NEAR WEST SIDE 27 EAST GARFIELD PARK 27 NEAR WEST SIDE 27 EAST GARFIELD PARK 28 NEAR WEST SIDE 29 EAST GARFIELD PARK 27 EAST GARFIELD PARK 28 NEAR WEST SIDE 29 EAST GARFIELD PARK 27 EAST GARFIELD PARK 28 EAST GARFIELD PARK 29 EAST GARFIELD PARK 21 EAST GARFIELD PARK 21 EAST GARFIELD PARK 22 EAST GARFIELD PARK 23 EAST GARFIELD PARK 24 EAST GARFIELD PARK 25 EAST GARFIELD PARK 26 EAST GARFIELD PARK 27 EAST GARFIELD PARK 28 EAST GARFIELD PARK 29 EAST GARFIELD PARK 21 EAST GARFIELD PARK 21 EAST GARFIELD PARK 21 EAST GARFIELD PARK 22 EAST GARFIELD PARK 23 EAST GARFIELD PARK 24 EAST GARFIELD PARK 25 EAST GARFIELD PARK 26 EAST GARFIELD PARK 27 EAST GARFIELD PARK 27 EAST GARFIELD PARK 28 EAST GARFIELD PARK | Unverified | |
| 12-07-319-017-0000 16-12-427-028-0000 16-12-427-054-0000 16-12-427-062-0000 16-13-205-027-0000 16-13-205-027-0000 16-13-330-0000 16-12-332-001-0000 16-12-312-019-0000 16-12-312-019-0000 16-12-312-019-0000 16-13-116-008-0000 16-12-316-038-0000 16-12-316-038-0000 16-12-316-038-0000 16-12-316-038-0000 16-12-310-038-0000 16-12-310-038-0000 16-12-310-038-0000 16-12-310-038-0000 16-12-316-038-0000 16-13-216-038-0000 16-13-316-038-0000 16-13-316-038-0000 16-13-316-038-0000 | 2847 W MADISON ST 2001 W LAKE ST 2618 W MADISON ST 22 N CAMPBELL AVE 2547 W WARREN BLVD 2634 W WILCON ST 2654 W ADAMS ST 139 N MOZART ST 131 N MOZART ST 131 N MOZART ST 218 N ALBANY AVE 2534 W WASHINGTON BLVD 2534 W WASHINGTON BLVD 2534 W WASHINGTON ST 2536 W MAYPOLE AVE 2534 W MADISON ST 2536 W LAKE ST 2741 W JACKSON BLVD 2737 W JACKSON BLVD 2737 W JACKSON BLVD 2737 W JACKSON BLVD | Owned by City | C1-2 C1-2 C2-2 M1-1 RT-4 M1-2 M1-2 M1-2 M1-2 RT-4 C1-2 M1-1 RT-4 PMD 4 C1-2 PMD 4 RT-4 RT-4 RT-4 RT-4 RT-4 RT-4 RT-4 RT- | 27 EAST GARFIELD PARK 27 EAST GARRIELD PARK 27 NEAR WEST SIDE 27 EAST GARFIELD PARK 27 EAST GARFIELD PARK 27 EAST GARFIELD PARK 27 EAST GARFIELD PARK 28 EAST GARFIELD PARK 27 EAST GARFIELD PARK 27 EAST GARFIELD PARK 28 EAST GARFIELD PARK 29 EAST GARFIELD PARK 27 NEAR WEST SIDE 27 EAST GARFIELD PARK 27 NEAR WEST SIDE 28 EAST GARFIELD PARK 27 NEAR WEST SIDE 28 EAST GARFIELD PARK 27 NEAR GARFIELD PARK 27 NEAR GARFIELD PARK 27 EAST GARFIELD PARK | Unverified Verified Partially Verified Verified Verified | |
| 12-07-319-017-0000 16-12-427-028-0000 16-12-427-054-0000 16-12-427-062-0000 16-13-205-027-0000 16-13-205-027-0000 16-13-330-0010000 16-12-332-001-0000 16-12-312-019-0000 16-12-312-019-0000 16-13-316-008-0000 16-13-316-008-0000 16-12-330-035-0000 16-12-330-035-0000 16-12-330-035-0000 16-13-316-008-0000 16-13-316-008-0000 16-13-316-008-0000 16-13-316-008-0000 16-13-316-008-0000 16-13-316-008-0000 16-13-316-008-0000 16-13-316-008-0000 16-13-316-008-0000 16-13-116-008-0000 | 2847 W MADISON ST 2001 W LAKE ST 2618 W MADISON ST 22 N CAMPBELL AVE 2547 W WARREN BLVD 2634 W WILCON ST 2654 W ADAMS ST 139 N MOZART ST 131 N MOZART ST 131 N MOZART ST 218 N ALBANY AVE 2934 W IFITH AVE 2534 W WASHINGTON BLVD 2943 W ADAMS ST 2536 W MAPPOLE AVE 2934 W MADISON ST 2932 W MADISON ST 2932 W MADISON ST 2932 W MADISON ST 2741 W JACKSON BLVD 2737 W JACKSON BLVD 2737 W JACKSON BLVD 3128 W WALNUT ST 639 N TRUMBULL AVE | Owned by City - | C1-2 C1-2 C2-2 M1-1 RT-4 M1-2 M1-2 M1-2 RT-4 RT-4 RT-4 C1-2 M1-1 RT-4 PMD 4 C1-2 C1-2 PMD 4 RT-4 RT-4 RT-4 RT-4 RT-4 RT-4 RT-4 RT- | 27 EAST GARFIELD PARK 27 EAST GARFIELD PARK 27 NEAR WEST SIDE 27 EAST GARFIELD PARK 27 NEAR WEST SIDE 27 EAST GARFIELD PARK 27 NEAR WEST SIDE 27 EAST GARFIELD PARK 27 NEAR WEST SIDE 27 EAST GARFIELD PARK 28 NEAR WEST SIDE 29 EAST GARFIELD PARK 21 EAST GARFIELD PARK 27 EAST GARFIELD PARK 28 NEAR WEST SIDE 29 EAST GARFIELD PARK 27 HUMBOLDT PARK 27 HUMBOLDT PARK 27 HUMBOLDT PARK | Unverified | 2/18/1986 - 12/2/1974 - 2/27/2019 - |
| 17-07-319-017-0000 16-12-427-028-0000 16-12-427-054-0000 16-13-205-027-0000 16-13-205-027-0000 16-13-205-027-0000 16-13-23-001-0000 16-12-323-001-0000 16-12-312-019-0000 16-12-312-019-0000 16-13-108-012-0000 16-13-116-008-0000 16-13-116-008-0000 16-12-310-00000 16-12-310-00000000000000000000000000000000 | 2847 W MADISON ST 2001 W LAKE ST 2618 W MADISON ST 22 N CAMPBELL AVE 2547 W WARREN BLVD 2654 W WILCOX ST 2654 W ADAMS ST 139 N MOZART ST 131 N MOZART ST 3124 W LAKE ST 2118 N LIBANY AVE 2939 W FIFTH AVE 2534 W WASHINGTON BLVD 2943 W ADAMS ST 2536 W MAYPOLE AVE 2934 W MADISON ST 2932 W MADISON ST 2932 W MADISON ST 2534 W LAKE ST 2741 W JACKSON BLVD 2737 W JACKSON BLVD 3128 W WALNUT ST 639 N TRUMBULL AVE 3154 W WALNUT ST | Owned by City | C1-2 C1-2 C2-2 M1-1 RT-4 M1-2 M1-2 M1-2 M1-2 RT-4 RT-4 C1-2 M1-1 RT-4 PMD 4 C1-2 PMD 4 RT-4 RT-4 RT-4 RT-4 RT-4 RT-4 RT-4 RT- | 27 EAST GARFIELD PARK 27 EAST GARRIELD PARK 27 NEAR WEST SIDE 27 EAST GARFIELD PARK 28 TEAST GARFIELD PARK 29 NEAR WEST SIDE 21 EAST GARFIELD PARK 27 NEAR WEST SIDE 21 EAST GARFIELD PARK 27 EAST GARFIELD PARK 28 TEAST GARFIELD PARK 29 EAST GARFIELD PARK 21 EAST GARFIELD PARK 27 EAST GARFIELD PARK 28 TEAST GARFIELD PARK 27 EAST GARFIELD PARK 27 EAST GARFIELD PARK 28 TEAST GARFIELD PARK 29 LEAST GARFIELD PARK 21 EAST GARFIELD PARK 21 HUMBOLDT PARK 21 HUMBOLDT PARK 21 HUMBOLDT PARK 21 EAST GARFIELD PARK 21 EAST GARFIELD PARK 21 HUMBOLDT PARK 21 EAST GARFIELD PARK 21 EAST GARFIELD PARK | Unverified Partially Verified Verified Unverified Unverified Unverified Unverified Unverified Unverified Unverified Unverified | |
| 12-07-319-017-0000 16-12-427-028-0000 16-12-427-054-0000 16-12-427-062-0000 16-13-205-027-0000 16-13-205-027-0000 16-13-33-001-0000 16-12-332-001-0000 16-12-312-019-0000 16-12-312-019-0000 16-13-116-008-0000 16-13-116-008-0000 16-12-310-310-30000 16-12-310-308-0000 16-12-310-308-0000 16-12-310-00000 16-113-216-009-0000 16-113-216-009-0000 16-113-216-009-0000 16-113-210-00000 16-113-210-00000 16-113-210-000000 16-113-210-0000000000000000000000000000000 | 2847 W MADISON ST 2001 W LAKE ST 2618 W MADISON ST 22 N CAMPBELL AVE 2547 W WARREN BLVD 2634 W WILCOX ST 2654 W ADAMS ST 139 N MOZART ST 131 N MOZART ST 3124 W LAKE ST 218 N ALBANY AVE 2534 W WASHINGTON BLVD 2943 W ADAMS ST 2536 W MAYPOLE AVE 2934 W MADISON ST 2932 W MADISON ST 2932 W MADISON ST 2737 W JACKSON BLVD 2737 W JACKSON BLVD 2737 W JACKSON BLVD 3128 W WALNUT ST 639 N TRUMBULL AVE 3154 W WALNUT ST 639 N TRUMBULL AVE 3154 W WALNUT ST | Owned by City | C1-2 C1-2 C2-2 M1-1 RT-4 M1-2 M1-2 M1-2 RT-4 RT-4 C1-2 M1-1 RT-4 PMD 4 C1-2 C1-2 PMD 4 RT-4 RT-4 RT-4 RT-4 RT-4 RT-4 RT-4 RT- | 27 EAST GARFIELD PARK 27 EAST GARRIELD PARK 27 NEAR WEST SIDE 27 EAST GARFIELD PARK 27 EAST GARFIELD PARK 27 EAST GARFIELD PARK 27 EAST GARFIELD PARK 28 EAST GARFIELD PARK 29 EAST GARFIELD PARK 20 EAST GARFIELD PARK 21 EAST GARFIELD PARK 22 EAST GARFIELD PARK 23 NEAR WEST SIDE 24 EAST GARFIELD PARK 25 NEAR WEST SIDE 26 EAST GARFIELD PARK 27 NEAR WEST SIDE 27 EAST GARFIELD PARK 28 EAST GARFIELD PARK 29 EAST GARFIELD PARK 21 EAST GARFIELD PARK 22 EAST GARFIELD PARK 23 EAST GARFIELD PARK 24 EAST GARFIELD PARK 25 EAST GARFIELD PARK 26 EAST GARFIELD PARK 27 EAST GARFIELD PARK 27 EAST GARFIELD PARK 27 EAST GARFIELD PARK 27 EAST GARFIELD PARK 28 EAST GARFIELD PARK 29 EAST GARFIELD PARK 21 EAST GARFIELD PARK 21 EAST GARFIELD PARK 22 EAST GARFIELD PARK 23 EAST GARFIELD PARK 24 EAST GARFIELD PARK 25 EAST GARFIELD PARK 26 EAST GARFIELD PARK 27 EAST GARFIELD PARK 28 EAST GARFIELD PARK 29 EAST GARFIELD PARK 21 EAST GARFIELD PARK 21 EAST GARFIELD PARK 21 EAST GARFIELD PARK 21 EAST GARFIELD PARK 22 EAST GARFIELD PARK 23 EAST GARFIELD PARK 24 EAST GARFIELD PARK 25 EAST GARFIELD PARK 26 EAST GARFIELD PARK 27 EAST GARFIELD PARK 27 EAST GARFIELD PARK 28 EAST GARFIELD PARK 29 EAST GARFIELD PARK 21 EAST GARFIELD PARK 22 EAST GARFIELD PARK 23 EAST GARFIELD PARK 24 EAST GARFIELD PARK 25 EAST GARFIELD PARK 26 EAST GARFIELD PARK 27 EAST GARFIELD PARK 27 EAST GARFIELD PARK 21 EAST GA | Unverified Partially Verified Partially Verified Partially Verified Unverified | 2/18/1986 - 12/2/1974 - 2/27/2019 - |
| 12-07-319-017-0000 16-12-427-028-0000 16-12-427-054-0000 16-12-427-062-0000 16-13-205-027-0000 16-13-205-027-0000 16-13-332-001-0000 16-12-333-001-0000 16-12-312-019-0000 16-13-312-019-0000 16-13-316-008-0000 16-13-316-008-0000 16-12-310-018-0000 16-12-310-018-0000 16-12-310-018-0000 16-12-310-018-0000 16-12-310-018-0000 16-12-310-018-0000 16-13-216-008-0000 16-13-216-008-0000 16-13-216-008-0000 16-13-216-008-0000 16-11-213-008-0000 16-11-213-008-0000 16-11-213-008-0000 16-11-213-008-0000 16-11-213-008-0000 16-11-213-008-0000 16-11-213-008-0000 | 2847 W MADISON ST 2001 W LAKE ST 2618 W MADISON ST 22 N CAMPBELL AVE 2547 W WARREN BLVD 2634 W WILCON ST 2654 W ADAMS ST 139 N MOZART ST 131 N MOZART ST 131 N MOZART ST 218 N ALBANY AVE 2934 W IFITH AVE 2534 W WASHINGTON BLVD 2943 W ADAMS ST 2536 W MADISON ST 2932 W MADISON ST 2932 W MADISON ST 2932 W MADISON ST 2549 W LAKE ST 2741 W JACKSON BLVD 2737 W JACKSON BLVD 2737 W JACKSON BLVD 2737 W JACKSON BLVD 3128 W WALNUT ST 639 N TRUMBULL AVE 3154 W WALNUT ST 3156 W LAKE ST 3156 W LAKE ST | Owned by City - | C1-2 C1-2 C2-2 M1-1 RT-4 M1-2 M1-2 M1-2 RT-4 RT-4 C1-2 M1-1 RT-4 PMD 4 C1-2 C1-2 PMD 4 RT-4 RT-4 RT-4 RT-4 RT-4 RT-4 RT-4 RT- | 27 EAST GARFIELD PARK 27 EAST GARFIELD PARK 27 NEAR WEST SIDE 27 EAST GARFIELD PARK 27 NEAR WEST SIDE 27 EAST GARFIELD PARK 27 NEAR WEST SIDE 27 EAST GARFIELD PARK 27 NEAR WEST SIDE 27 EAST GARFIELD PARK 28 TEAST GARFIELD PARK 29 EAST GARFIELD PARK 21 EAST GARFIELD PARK 27 EAST GARFIELD PARK 28 EAST GARFIELD PARK 29 EAST GARFIELD PARK 21 EAST GARFIELD PARK 21 EAST GARFIELD PARK 22 EAST GARFIELD PARK 23 EAST GARFIELD PARK 24 EAST GARFIELD PARK 26 EAST GARFIELD PARK 27 EAST GARFIELD PARK 28 EAST GARFIELD PARK 29 EAST GARFIELD PARK 21 EAST GARFIELD PARK 21 EAST GARFIELD PARK 22 EAST GARFIELD PARK 23 EAST GARFIELD PARK 24 EAST GARFIELD PARK 25 EAST GARFIELD PARK 26 EAST GARFIELD PARK 27 EAST GARFIELD PARK 28 EAST GARFIELD PARK 28 EAST GARFIELD PARK 29 EAST GARFIELD PARK 20 EAST GARFIELD PARK 21 EAST GARFIELD PARK 22 EAST GARFIELD PARK 23 EAST GARFIELD PARK 24 EAST GARFIELD PARK 25 EAST GARFIELD PARK 26 EAST GARFIELD PARK 27 EAST GARFIELD PARK 28 EAST GARFIELD PARK 29 EAST GARFIELD PARK 21 EAST GARFIELD PARK 22 EAST GARFIELD PARK 23 EAST GARFIELD PARK 24 EAST GARFIELD PARK 25 EAST GARFIELD PARK 26 EAST GARFIELD PARK 27 EAST GARFIELD PARK 28 EAST GARFIELD PARK 29 EAST GARFIELD PARK 21 EAST G | Unverified | 2/18/1986 - 12/2/1974 - 2/27/2019 - |
| 17-07-319-017-0000 16-12-427-028-0000 16-12-427-054-0000 16-13-205-027-0000 16-13-205-027-0000 16-13-205-027-0000 16-13-23-001-0000 16-12-323-001-0000 16-12-312-019-0000 16-12-312-019-0000 16-13-108-012-0000 16-13-116-008-0000 16-13-116-008-0000 16-12-310-00000 16-12-310-00000000000000000000000000000000 | 2847 W MADISON ST 2001 W LAKE ST 2618 W MADISON ST 22 N CAMPBELL AVE 2547 W WARREN BLVD 2634 W WILCOX ST 2654 W ADAMS ST 139 N MOZART ST 131 N MOZART ST 3124 W LAKE ST 2118 N LABANY AVE 2939 W FIFTH AVE 2534 W WASHINGTON BLVD 2943 W ADAMS ST 2536 W MAYPOLE AVE 2934 W MADISON ST 2932 W MADISON ST 2932 W MADISON ST 2932 W JAKE ST 2741 W JACKSON BLVD 3128 W WALNUT ST 639 N TRUMBULL AVE 3154 W WALNUT ST 3156 W LAKE ST | Owned by City | C1-2 C1-2 C2-2 M1-1 RT-4 M1-2 M1-2 M1-2 M1-2 RT-4 RT-4 C1-2 M1-1 RT-4 PMD 4 C1-2 PMD 4 RT-4 RT-4 RT-4 RT-4 RT-4 RT-4 RT-4 RT- | 27 EAST GARFIELD PARK 27 EAST GARRIELD PARK 27 NEAR WEST SIDE 27 EAST GARFIELD PARK 27 EAST GARRIELD PARK 27 EAST GARRIELD PARK 28 EAST GARRIELD PARK 29 EAST GARRIELD PARK 27 EAST GARRIELD PARK 27 EAST GARRIELD PARK 28 NEAR WEST SIDE 29 EAST GARRIELD PARK 27 NEAR WEST SIDE 27 EAST GARRIELD PARK 28 EAST GARRIELD PARK 29 NEAR WEST SIDE 21 EAST GARRIELD PARK 27 EAST GARRIELD PARK 27 EAST GARRIELD PARK 28 EAST GARRIELD PARK 29 EAST GARRIELD PARK 21 EAST GARRIELD PARK 21 EAST GARRIELD PARK 22 EAST GARRIELD PARK 23 EAST GARRIELD PARK 24 EAST GARRIELD PARK 26 EAST GARRIELD PARK 27 EAST GARRIELD PARK 28 HUMBOLDT PARK 27 EAST GARRIELD PARK 28 EAST GARRIELD PARK 27 EAST GARRIELD PARK 28 EAST GARRIELD PARK 29 EAST GARRIELD PARK 21 EAST GARRIELD PARK 21 EAST GARRIELD PARK 21 EAST GARRIELD PARK 21 EAST GARRIELD PARK 22 EAST GARRIELD PARK 23 HUMBOLDT PARK 24 HUMBOLDT PARK 26 HUMBOLDT PARK 27 HUMBOLDT PARK | Unverified Partially Verified Partially Verified Verified Unverified | 2/18/1986 - 12/2/1974 - 2/27/2019 - - 5/29/1969 - |
| 12-07-319-017-0000 16-12-427-028-0000 16-12-427-054-0000 16-12-427-062-0000 16-13-205-027-0000 16-13-205-027-0000 16-13-33-001-0000 16-12-332-001-0000 16-12-312-019-0000 16-12-312-019-0000 16-12-312-019-0000 16-13-116-008-0000 16-13-116-008-0000 16-12-310-009-0000 16-12-310-009-0000 16-12-310-009-0000 16-12-310-009-0000 16-12-310-009-0000 16-11-211-008-0000 16-11-211-008-0000 16-11-211-008-0000 16-11-211-008-0000 16-11-211-008-0000 16-11-211-008-0000 16-11-211-008-0000 16-11-211-008-0000 16-11-211-008-0000 16-11-211-008-0000 16-11-211-008-0000 16-11-211-008-0000 16-11-211-008-0000 16-11-211-008-0000 | 2847 W MADISON ST 2001 W LAKE ST 2018 W MADISON ST 22 N CAMPBELL AVE 2547 W WARREN BLVD 2634 W WILCON ST 2654 W ADAMS ST 139 N MOZART ST 131 N MOZART ST 131 N MOZART ST 3124 W LAKE ST 218 N ALBANY AVE 2939 W FIFTH AVE 2534 W WASHINGTON BLVD 2943 W ADAMS ST 2536 W MAYPOLE AVE 2934 W MADISON ST 2536 W MAYPOLE AVE 2934 W MADISON ST 2549 W LAKE ST 2741 W JACKSON BLVD 2737 W JACKSON BLVD 2737 W JACKSON BLVD 3128 W WALNUT ST 639 N TRUMBULL AVE 3154 W WALNUT ST 3156 W LAKE ST 3314 W OHIO ST 550 N TRUMBULL AVE 551 W WALNUT ST 550 N TRUMBULL AVE 551 W WALNUT ST 550 N TRUMBULL AVE | Owned by City | C1-2 C1-2 C2-2 M1-1 RT-4 M1-2 M1-2 M1-2 RT-4 RT-4 C1-2 M1-1 RT-4 PMD 4 C1-2 C1-2 PMD 4 RT-4 RT-4 RT-4 RT-4 RT-4 RT-4 RT-3 RT-4 RT-4 RT-4 RT-4 RT-4 RT-4 RT-4 RT-4 | 27 EAST GARFIELD PARK 27 EAST GARFIELD PARK 27 NEAR WEST SIDE 27 EAST GARFIELD PARK 27 EAST GARFIELD PARK 27 EAST GARFIELD PARK 28 EAST GARFIELD PARK 29 EAST GARFIELD PARK 20 EAST GARFIELD PARK 21 EAST GARFIELD PARK 22 EAST GARFIELD PARK 23 NEAR WEST SIDE 24 EAST GARFIELD PARK 25 NEAR WEST SIDE 26 EAST GARFIELD PARK 27 NEAR WEST SIDE 27 EAST GARFIELD PARK 28 EAST GARFIELD PARK 29 EAST GARFIELD PARK 21 EAST GARFIELD PARK 21 EAST GARFIELD PARK 22 EAST GARFIELD PARK 23 EAST GARFIELD PARK 24 EAST GARFIELD PARK 25 EAST GARFIELD PARK 26 EAST GARFIELD PARK 27 EAST GARFIELD PARK 28 EAST GARFIELD PARK 29 EAST GARFIELD PARK 21 HUMBOLDT PARK 27 HUMBOLDT PARK 28 HUMBOLDT PARK | Unverified | 2/18/1986 - 12/2/1974 - 2/27/2019 - |
| 12-07-319-017-0000 16-12-427-028-0000 16-12-427-054-0000 16-12-427-062-0000 16-13-205-027-0000 16-13-205-027-0000 16-13-338-001-0000 16-12-333-001-0000 16-12-312-019-0000 16-12-312-019-0000 16-13-116-008-0000 16-13-316-008-0000 16-12-310-0000 16-12-310-0000 16-12-310-0000 16-12-310-0000 16-12-310-0000 16-12-310-0000 16-12-310-0000 16-13-216-008-0000 16-13-216-008-0000 16-13-216-008-0000 16-13-216-008-0000 16-11-213-008-0000 16-11-213-008-0000 16-11-213-008-0000 16-11-213-008-0000 16-11-213-008-0000 16-11-213-008-0000 16-11-213-008-0000 16-11-213-008-0000 16-11-213-008-0000 16-11-213-008-0000 16-11-213-008-0000 16-11-218-013-00000 16-11-218-013-00000 16-11-218-013-00000 16-11-218-013-000000 16-11-218-013-000000 | 2847 W MADISON ST 2001 W LAKE ST 2018 W MADISON ST 22 N CAMPBELL AVE 2547 W WARREN BLVD 2634 W WILCON ST 2654 W ADAMS ST 139 N MOZART ST 131 N MOZART ST 131 N MOZART ST 3124 W LAKE ST 218 N ALBANY AVE 2939 W FIFTH AVE 2534 W WASHINGTON BLVD 2943 W ADAMS ST 2536 W MADISON ST 2932 W MADISON ST 2932 W MADISON ST 2932 W MADISON ST 2549 W LAKE ST 2741 W JACKSON BLVD 2737 W JACKSON BLVD 2737 W JACKSON BLVD 3128 W WALNUT ST 639 N TRUMBULL AVE 3154 W WALNUT ST 3156 W LAKE ST 3114 W OHIO ST 550 N TRUMBULL AVE 2112 W VAN BUREN ST 2563 W LAKE ST | Owned by City | C1-2 C1-2 C1-2 C2-2 M1-1 RT-4 M1-2 M1-2 M1-2 RT-4 RT-4 RT-4 PMD 4 C1-2 C1-2 PMD 4 RT-4 RT-4 RT-4 RT-4 RT-4 RT-4 RT-4 RT- | 27 EAST GARFIELD PARK 27 EAST GARRIELD PARK 27 NEAR WEST SIDE 27 EAST GARRIELD PARK 27 NEAR WEST SIDE 27 EAST GARRIELD PARK 27 NEAR WEST SIDE 27 EAST GARRIELD PARK 27 NEAR WEST SIDE 27 EAST GARRIELD PARK 28 HUMBOLDT PARK 29 EAST GARRIELD PARK 21 EAST GARRIELD PARK 21 EAST GARRIELD PARK 22 EAST GARRIELD PARK 23 HUMBOLDT PARK 24 HUMBOLDT PARK 25 HUMBOLDT PARK 27 NEAR WEST SIDE | Unverified | 2/18/1986 - 12/2/1974 - 2/27/2019 - - 5/29/1969 - |
| 12-07-319-017-0000 16-12-427-028-0000 16-12-427-054-0000 16-12-327-054-0000 16-13-205-027-0000 16-13-205-027-0000 16-13-23-001-0000 16-12-323-001-0000 16-12-312-019-0000 16-12-312-019-0000 16-13-108-012-0000 16-13-116-008-0000 16-13-116-008-0000 16-12-310-305-0000 16-12-310-00000 16-12-310-00000 16-12-310-00000000000000000000000000000000 | 2847 W MADISON ST 2001 W LAKE ST 2618 W MADISON ST 22 N CAMPBELL AVE 2547 W WARREN BLVD 2634 W WILCOX ST 2654 W ADAMS ST 139 N MOZART ST 131 N MOZART ST 3124 W LAKE ST 218 N ALBANY AVE 2939 W FIFTH AVE 2534 W WASHINGTON BLVD 2943 W ADAMS ST 2536 W MAYPOLE AVE 2934 W MADISON ST 2932 W MADISON ST 2932 W MADISON ST 2932 W MADISON ST 2931 W ALAKE ST 2741 W JACKSON BLVD 3128 W WALNUT ST 639 N TRUMBULL AVE 3154 W WALNUT ST 3156 W LAKE ST 3314 W OHIO ST 550 N TRUMBULL AVE 2912 W VAN BUREN ST 2563 W LAKE ST | Owned by City | C1-2 C1-2 C2-2 M1-1 RT-4 M1-2 M1-2 M1-2 RT-4 RT-4 RT-4 PMD 4 C1-2 PMD 4 RT-4 RT-4 RT-4 RT-4 RT-4 RT-4 RT-4 RT- | 27 EAST GARFIELD PARK 27 EAST GARRIELD PARK 27 NEAR WEST SIDE 27 EAST GARFIELD PARK 27 EAST GARRIELD PARK 27 EAST GARRIELD PARK 27 EAST GARRIELD PARK 28 EAST GARRIELD PARK 29 EAST GARRIELD PARK 20 EAST GARRIELD PARK 21 EAST GARRIELD PARK 22 EAST GARRIELD PARK 23 NEAR WEST SIDE 24 EAST GARRIELD PARK 26 EAST GARRIELD PARK 27 EAST GARRIELD PARK 27 EAST GARRIELD PARK 28 EAST GARRIELD PARK 29 EAST GARRIELD PARK 21 EAST GARRIELD PARK 21 EAST GARRIELD PARK 22 EAST GARRIELD PARK 23 EAST GARRIELD PARK 24 EAST GARRIELD PARK 25 EAST GARRIELD PARK 26 EAST GARRIELD PARK 27 EAST GARRIELD PARK 28 EAST GARRIELD PARK 29 EAST GARRIELD PARK 21 EAST GARRIELD PARK 21 EAST GARRIELD PARK 22 EAST GARRIELD PARK 23 EAST GARRIELD PARK 24 EAST GARRIELD PARK 26 EAST GARRIELD PARK 27 EAST GARRIELD PARK 28 EAST GARRIELD PARK 29 EAST GARRIELD PARK 21 EAST GARRIELD PARK 21 EAST GARRIELD PARK 22 EAST GARRIELD PARK 23 EAST GARRIELD PARK 24 EAST GARRIELD PARK 25 EAST GARRIELD PARK 26 EAST GARRIELD PARK 27 EAST GARRIELD PARK 28 EAST GARRIELD PARK 29 EAST GARRIELD PARK 21 EAST GARRIELD PARK 21 EAST GARRIELD PARK 21 EAST GARRIELD PARK 22 EAST GARRIELD PARK 23 EAST GARRIELD PARK 24 EAST GARRIELD PARK 25 EAST GARRIELD PARK 26 EAST GARRIELD PARK 27 EAST GARRIELD PARK 27 EAST GARRIELD PARK 28 EAST GARRIELD PARK 29 EAST GARRIELD PARK 21 EAST GARRIELD PARK 21 EAST GARRIELD PARK 21 EAST GARRIELD PARK 21 EAST GARRIELD PARK 22 EAST GARRIELD PARK 23 EAST GARRIELD PARK 24 EAST GARRIELD PARK 25 EAST GARRIELD PARK 26 EAST GARRIELD PARK 27 EAST GARRIELD PARK 28 EAST GARRIELD PARK 29 EAST GARRIELD PARK 29 EAST GARRIELD PARK 20 EAST GARRIELD PARK 21 EAST GARRIELD PARK 21 EAST GARRIELD PARK 21 EAST GARRIELD PARK 21 EAS | Unverified | 2/18/1986 - 12/2/1974 - 2/27/2019 - - 5/29/1969 - |
| 12-07-319-017-0000 16-12-427-028-0000 16-12-427-054-0000 16-12-427-062-0000 16-13-205-027-0000 16-13-205-027-0000 16-13-233-001-0000 16-12-312-019-0000 16-12-312-019-0000 16-12-312-019-0000 16-13-310-010-0000 16-13-310-0000 16-13-310-0000 16-13-310-000000 16-13-310-00000 16-13-310-00000 16-12-310-00000 16-12-310-000000 16-13-216-008-0000 16-13-216-008-0000 16-13-216-008-0000 16-13-216-008-0000 16-13-216-008-0000 16-13-216-008-0000 16-13-216-008-0000 16-13-216-008-0000 16-13-216-008-0000 16-13-216-008-0000 16-13-216-008-0000 16-13-218-008-0000 16-13-218-008-0000 16-13-218-008-0000 16-13-218-008-0000 16-13-218-008-0000 16-13-218-008-0000 16-13-218-008-0000 16-13-218-008-0000 16-13-218-008-0000 16-13-218-008-0000 16-13-218-008-0000 16-13-218-008-0000 16-13-218-008-0000 16-13-218-008-0000 16-13-218-008-0000 16-13-218-008-0000 | 2847 W MADISON ST 2001 W LAKE ST 2618 W MADISON ST 22 N CAMPBELL AVE 2547 W WARREN BLVD 2634 W WILCON ST 2654 W ADAMS ST 139 N MOZART ST 131 N MOZART ST 131 N MOZART ST 3124 W LAKE ST 218 N ALBANY AVE 2534 W WASHINGTON BLVD 2943 W ADAMS ST 2536 W MAYPOLE AVE 2934 W MADISON ST 2536 W MAYPOLE AVE 2934 W MADISON ST 2737 W JACKSON BLVD 2737 W JACKSON BLVD 2737 W JACKSON BLVD 3128 W WALNUT ST 3156 W LAKE ST 314 W OHIO ST 550 N TRUMBULL AVE 2912 W WAN BUREN ST 2563 W LAKE ST 2563 W LAKE ST 2563 W LAKE ST 2565 W TRUMBULL AVE | Owned by City | C1-2 C1-2 C2-2 M1-1 RT-4 M1-2 M1-2 M1-2 RT-4 RT-4 C1-2 M1-1 RT-4 PMD 4 C1-2 C1-2 PMD 4 RT-4 RT-4 RT-4 RT-4 RT-4 RT-4 RT-4 RT- | 27 EAST GARFIELD PARK 27 EAST GARFIELD PARK 27 EAST GARFIELD PARK 27 NEAR WEST SIDE 27 NEAR WEST SIDE 27 NEAR WEST SIDE 27 NEAR WEST SIDE 27 EAST GARFIELD PARK 27 EAST GARFIELD PARK 28 EAST GARFIELD PARK 29 EAST GARFIELD PARK 20 EAST GARFIELD PARK 21 EAST GARFIELD PARK 22 EAST GARFIELD PARK 23 EAST GARFIELD PARK 24 EAST GARFIELD PARK 25 EAST GARFIELD PARK 26 EAST GARFIELD PARK 27 NEAR WEST SIDE 27 EAST GARFIELD PARK 27 NEAR WEST SIDE 28 EAST GARFIELD PARK 29 EAST GARFIELD PARK 21 EAST GARFIELD PARK 21 EAST GARFIELD PARK 22 EAST GARFIELD PARK 23 EAST GARFIELD PARK 24 EAST GARFIELD PARK 25 EAST GARFIELD PARK 26 EAST GARFIELD PARK 27 EAST GARFIELD PARK 27 EAST GARFIELD PARK 28 EAST GARFIELD PARK 29 HUMBOLDT PARK 21 HUMBOLDT PARK 21 EAST GARFIELD PARK 22 HAST GARFIELD PARK 23 HUMBOLDT PARK 24 HUMBOLDT PARK 25 EAST GARFIELD PARK 26 HEART WEST SIDE 27 NEAR WEST SIDE 27 HUMBOLDT PARK | Unverified | 2/18/1986 - 12/2/1974 - 2/27/2019 - - 5/29/1969 - |
| 12-07-319-017-0000 16-12-427-028-0000 16-12-427-054-0000 16-12-427-052-0000 16-13-205-027-0000 16-13-205-027-0000 16-13-338-001-0000 16-12-333-001-0000 16-12-312-019-0000 16-13-118-012-0000 16-13-116-008-0000 16-13-116-008-0000 16-12-416-038-0000 16-12-310-0000 16-12-310-0000 16-12-310-0000 16-12-310-0000 16-12-310-0000 16-13-216-008-0000 16-13-216-008-0000 16-13-216-008-0000 16-13-216-008-0000 16-11-213-008-0000 16-11-213-008-0000 16-11-213-008-0000 16-11-213-008-0000 16-11-213-008-0000 16-11-213-008-0000 16-11-213-008-0000 16-11-213-008-0000 16-11-213-008-0000 16-11-213-008-0000 16-11-213-008-0000 16-11-213-008-0000 16-11-213-008-0000 16-11-213-008-0000 16-11-213-008-0000 16-11-213-008-0000 16-11-213-008-0000 16-11-213-008-0000 16-11-213-008-0000 16-11-213-008-0000 16-11-213-008-0000 | 2847 W MADISON ST 2001 W LAKE ST 2018 W MADISON ST 22 N CAMPBELL AVE 2547 W WARREN BLVD 2634 W WILCON ST 2654 W ADAMS ST 139 N MOZART ST 131 N MOZART ST 131 N MOZART ST 3124 W LAKE ST 218 N ALBANY AVE 2939 W FIFTH AVE 2534 W WASHINGTON BLVD 2943 W ADAMS ST 2536 W MADISON ST 2932 W MADISON ST 2932 W MADISON ST 2549 W LAKE ST 2741 W JACKSON BLVD 2737 W JACKSON BLVD 2737 W JACKSON BLVD 3128 W WALNUT ST 3156 W LAKE ST 3156 W LAKE ST 3156 W LAKE ST 3156 W LAKE ST 2551 W MALWILL AVE 3154 W WALNUT ST 3156 W LAKE ST 3156 W LAKE ST 2551 W AND ST 2552 W MADISON ST 2553 W LAKE ST 2554 W LAKE ST 2554 W LAKE ST 2554 W LAKE ST 2555 W LAKE ST 2555 W LAKE ST 2555 W LAKE ST 2550 W LAKE ST 2551 W MASPOLE AVE | Owned by City | C1-2 C1-2 C2-2 M1-1 RT-4 M1-2 M1-2 M1-2 M1-2 RT-4 C1-2 M1-1 RT-4 PMD 4 C1-2 C1-2 PMD 4 RT-4 RT-4 RT-4 RT-4 RT-4 RT-4 RT-4 RT- | 27 EAST GARFIELD PARK 27 EAST GARFIELD PARK 27 NEAR WEST SIDE 27 EAST GARFIELD PARK 27 NEAR WEST SIDE 27 EAST GARFIELD PARK 27 NEAR WEST SIDE 27 EAST GARFIELD PARK 27 NEAR WEST SIDE 27 EAST GARFIELD PARK 28 EAST GARFIELD PARK 29 EAST GARFIELD PARK 21 HUMBOLDT PARK 21 HUMBOLDT PARK 27 HUMBOLDT PARK 27 NEAR WEST SIDE | Unverified | 2/18/1986 - 12/2/1974 - 2/27/2019 - - 5/29/1969 - |
| 12-07-319-017-0000 16-12-427-028-0000 16-12-427-054-0000 16-12-427-062-0000 16-13-205-027-0000 16-13-205-027-0000 16-13-205-027-0000 16-12-312-019-0000 16-12-312-019-0000 16-12-312-019-0000 16-13-116-008-0000 16-13-116-008-0000 16-12-3108-012-0000 16-12-3108-012-0000 16-12-3108-012-0000 16-12-3108-0000 16-12-3108-0000 16-12-3108-0000 16-12-3108-0000 16-12-3108-0000 16-12-3108-0000 16-13-216-009-0000 16-13-216-009-0000 16-13-216-009-0000 16-13-216-009-0000 16-13-118-108-0000 16-13-118-108-0000 16-12-312-008-0000 16-11-218-018-00000 16-11-218-018-00000 16-11-218-018-00000 16-11-218-018-00000 16-11-218-018-00000 16-11-218-018-00000 16-11-218-018-00000 16-11-218-018-00000 16-11-218-018-00000 16-11-218-018-00000 16-11-218-018-00000 16-11-218-018-00000 16-11-218-018-00000 16-11-218-018-000000 16-11-218-018-0000000000000000000000000000 | 2847 W MADISON ST 2001 W LAKE ST 2618 W MADISON ST 22 N CAMPBELL AVE 2547 W WARREN BLVD 2634 W WILCOX ST 2654 W ADAMS ST 139 N MOZART ST 131 N MOZART ST 3124 W LAKE ST 218 N ALBANY AVE 2939 W FIFTH AVE 2534 W WASHINGTON BLVD 2943 W ADAMS ST 2536 W MAYPOLE AVE 2934 W MADISON ST 2932 W MADISON ST 2932 W MADISON ST 2932 W MADISON ST 3932 W MADISON ST 2737 W JACKSON BLVD 3128 W WALNUT ST 639 N TRUMBULL AVE 3154 W WALNUT ST 3156 W LAKE ST 3314 W OHIO ST 550 N TRUMBULL AVE 2912 W VAN BUREN ST 2563 W LAKE ST 3314 W OHIO ST 556 N TRUMBULL AVE 2912 W VAN BUREN ST 2563 W LAKE ST 551 N TRUMBULL AVE 2512 W MAYPOLE AVE 1666 W MADISON ST | Owned by City | C1-2 C1-2 C2-2 M1-1 RT-4 M1-2 M1-2 M1-2 RT-4 RT-4 C1-2 M1-1 RT-4 PMD 4 C1-2 PMD 4 RT-4 RT-4 RT-4 RT-4 RT-4 RT-4 RT-4 RT- | 27 EAST GARFIELD PARK 27 EAST GARRIELD PARK 27 NEAR WEST SIDE 27 EAST GARFIELD PARK 27 EAST GARRIELD PARK 27 EAST GARRIELD PARK 28 EAST GARRIELD PARK 29 EAST GARRIELD PARK 20 EAST GARRIELD PARK 21 EAST GARRIELD PARK 22 EAST GARRIELD PARK 23 NEAR WEST SIDE 24 EAST GARRIELD PARK 25 NEAR WEST SIDE 26 EAST GARRIELD PARK 27 EAST GARRIELD PARK 28 EAST GARRIELD PARK 29 EAST GARRIELD PARK 21 EAST GARRIELD PARK 21 EAST GARRIELD PARK 22 EAST GARRIELD PARK 23 EAST GARRIELD PARK 24 EAST GARRIELD PARK 25 EAST GARRIELD PARK 26 EAST GARRIELD PARK 27 EAST GARRIELD PARK 28 EAST GARRIELD PARK 29 EAST GARRIELD PARK 21 EAST GARRIELD PARK 21 EAST GARRIELD PARK 22 EAST GARRIELD PARK 23 EAST GARRIELD PARK 24 EAST GARRIELD PARK 26 EAST GARRIELD PARK 27 EAST GARRIELD PARK 28 EAST GARRIELD PARK 29 EAST GARRIELD PARK 21 EAST GARRIELD PARK 21 EAST GARRIELD PARK 22 EAST GARRIELD PARK 23 EAST GARRIELD PARK 24 EAST GARRIELD PARK 25 EAST GARRIELD PARK 26 EAST GARRIELD PARK 27 EAST GARRIELD PARK 28 EAST GARRIELD PARK 29 EAST GARRIELD PARK 21 EAST GARRIELD PARK 21 EAST GARRIELD PARK 22 EAST GARRIELD PARK 23 EAST GARRIELD PARK 24 EAST GARRIELD PARK 25 EAST GARRIELD PARK 26 EAST GARRIELD PARK 27 EAST GARRIELD PARK 28 EAST GARRIELD PARK 29 EAST GARRIELD PARK 21 EAST GARRIELD PARK 21 EAST GARRIELD PARK 21 EAST GARRIELD PARK 22 EAST GARRIELD PARK 23 EAST GARRIELD PARK 24 EAST GARRIELD PARK 25 EAST GARRIELD PARK 26 EAST GARRIELD PARK 27 EAST GARRIELD PARK 27 EAST GARRIELD PARK 28 EAST GARRIELD PARK 29 EAST GARRIELD PARK 21 EAST GARRIELD PARK 21 EAST GARRIELD PARK 21 EAST GARRIELD PARK 21 EAST GARRIELD PARK 22 EAST GARRIELD PARK 24 EAST GARRIELD PARK 25 EAST GARRIELD PARK 26 EAST GARRIELD PARK 27 EAST GARRIELD PARK 27 EAST GARRIELD PARK 28 EAST GARRIELD PARK 29 EAST GARRIELD PARK 29 EAST GARRIELD PARK 21 EAST GARRIELD PARK 21 EAST GARRIELD PARK 21 EAST GARRIELD PARK 21 EAST GARRIELD PARK 22 EAST GARRIELD PARK 26 EAST GARRIELD PARK 27 EAST GARRIELD PARK 27 EAST GA | Unverified | 2/18/1986 - 12/2/1974 - 2/27/2019 - - 5/29/1969 - |
| 12-07-319-017-0000 16-12-427-028-0000 16-12-427-054-0000 16-12-427-054-0000 16-13-205-027-0000 16-13-205-027-0000 16-13-320-0010000 16-12-312-019-0000 16-12-312-019-0000 16-12-312-019-0000 16-12-312-019-0000 16-13-31-019-0000 16-13-31-019-0000 16-13-31-019-0000 16-13-31-019-0000 16-13-31-019-0000 16-13-31-019-0000 16-13-216-008-0000 16-13-216-008-0000 16-13-216-009-0000 16-13-216-009-0000 16-13-216-009-0000 16-13-216-009-0000 16-13-216-009-0000 16-13-218-018-0000 16-12-318-018-0000 16-12-318-018-0000 16-11-211-006-0000 16-11-211-006-0000 16-11-211-006-0000 16-11-211-00000 16-11-211-00000 16-11-211-00000 16-11-211-00000 16-11-211-00000 16-11-211-000000 16-11-211-000000 16-11-211-000000 16-11-211-000000000000000000000000000000 | 2847 W MADISON ST 2001 W LAKE ST 2018 W MADISON ST 22 N CAMPBELL AVE 2547 W WARREN BLVD 2634 W WILCON ST 2654 W ADAMS ST 139 N MOZART ST 131 N MOZART ST 131 N MOZART ST 3124 W LAKE ST 218 N ALBANY AVE 2939 W FIFTH AVE 2534 W WASHINGTON BLVD 2943 W ADAMS ST 2536 W MAYPOLE AVE 2934 W MADISON ST 2536 W MAYPOLE AVE 2934 W MADISON ST 2549 W LAKE ST 2741 W JACKSON BLVD 2737 W JACKSON BLVD 2737 W JACKSON BLVD 3128 W WALNUT ST 3156 W LAKE ST 314 W WALNUT ST 3156 W LAKE ST 350 N TRUMBULL AVE 2512 W WAN BUREN ST 2563 W LAKE ST 2563 W LAKE ST 2563 W LAKE ST 2565 W TRUMBULL AVE 2512 W WAN BUREN ST 2565 W LAKE ST 2565 W TRUMBULL AVE 2512 W WAN BUREN ST 2565 W LAKE ST 2565 W TRUMBULL AVE 2522 W MAYPOLE AVE 2522 W MAYPOLE AVE 1666 W MADISON ST 3146 W WARREN BLVD | Owned by City | C1-2 C1-2 C2-2 M1-1 RT-4 M1-2 M1-2 M1-2 RT-4 RT-4 C1-2 M1-1 RT-4 PMD 4 C1-2 C1-2 PMD 4 RT-4 RT-4 RT-4 RT-4 RT-4 RT-4 RT-4 RT- | 27 EAST GARFIELD PARK 27 EAST GARFIELD PARK 27 NEAR WEST SIDE 27 EAST GARFIELD PARK 27 EAST GARFIELD PARK 28 EAST GARFIELD PARK 29 EAST GARFIELD PARK 20 EAST GARFIELD PARK 21 EAST GARFIELD PARK 22 EAST GARFIELD PARK 23 NEAR WEST SIDE 24 EAST GARFIELD PARK 26 NEAR WEST SIDE 27 EAST GARFIELD PARK 27 NEAR WEST SIDE 28 EAST GARFIELD PARK 29 NEAR WEST SIDE 21 EAST GARFIELD PARK 21 EAST GARFIELD PARK 21 EAST GARFIELD PARK 22 EAST GARFIELD PARK 23 EAST GARFIELD PARK 24 EAST GARFIELD PARK 25 EAST GARFIELD PARK 26 EAST GARFIELD PARK 27 EAST GARFIELD PARK 28 EAST GARFIELD PARK 29 EAST GARFIELD PARK 21 EAST GARFIELD PARK 21 EAST GARFIELD PARK 22 EAST GARFIELD PARK 23 HUMBOLDT PARK 24 HUMBOLDT PARK 25 EAST GARFIELD PARK 26 HUMBOLDT PARK 27 HEAR WEST SIDE 27 NEAR WEST SIDE 28 EAST GARFIELD PARK | Unverified | 2/18/1986 - 12/2/1974 - 2/27/2019 - - 5/29/1969 - |
| 12-07-319-017-0000 16-12-427-028-0000 16-12-427-054-0000 16-12-427-062-0000 16-13-205-027-0000 16-13-205-027-0000 16-13-338-001-0000 16-12-312-019-0000 16-12-312-019-0000 16-12-312-019-0000 16-13-3116-008-0000 16-13-3116-008-0000 16-12-312-038-0000 16-12-312-038-0000 16-12-313-035-0000 16-12-313-035-0000 16-12-313-035-0000 16-13-3116-008-0000 16-13-3116-008-0000 16-13-3116-008-0000 16-13-3116-008-0000 16-13-3116-008-0000 16-13-3116-008-0000 16-13-3116-008-0000 16-13-3118-008-0000 16-13-3118-008-0000 16-13-3118-008-0000 16-11-2118-018-0000 16-11-218-018-00000 16-11-218-018-00000 16-11-218-018-00000 16-11-218-018-00000 16-11-218-018-000000 16-11-218-018-0000000000000000000000000000 | 2847 W MADISON ST 2001 W LAKE ST 2618 W MADISON ST 22 N CAMPBELL AVE 2547 W WARREN BLVD 2654 W WILCOX ST 2654 W ADAMS ST 139 N MOZART ST 131 N MOZART ST 1311 N MOZART ST 13124 W LAKE ST 2118 A LLBANY AVE 2939 W FIFTH AVE 2534 W WASHINGTON BLVD 2943 W ADAMS ST 2536 W MAYPOLE AVE 2934 W MADISON ST 2536 W MAYPOLE AVE 2934 W MADISON ST 2549 W LAKE ST 2741 W JACKSON BLVD 3128 W WALNUT ST 3156 W LAKE ST 3156 W LAKE ST 3156 W LAKE ST 3156 W LAKE ST 3563 W LAKE ST 3563 W LAKE ST 3563 W LAKE ST 3564 W LAKE ST 3564 W LAKE ST 3565 W MAYPOLE AVE 1666 W MADISON ST 3146 W WARREN BLVD 3123 W LAKE ST | Owned by City | C1-2 C1-2 C2-2 M1-1 RT-4 M1-2 M1-2 M1-2 M1-2 RT-4 RT-4 C1-2 M1-1 RT-4 PMD 4 C1-2 C1-2 PMD 4 RT-4 RT-4 RT-4 RT-4 RT-4 RT-4 RT-4 RT- | 27 EAST GARFIELD PARK 27 EAST GARFIELD PARK 27 NEAR WEST SIDE 27 EAST GARFIELD PARK 27 NEAR WEST SIDE 27 EAST GARFIELD PARK 27 NEAR WEST SIDE 28 EAST GARFIELD PARK 27 EAST GARFIELD PARK 28 EAST GARFIELD PARK 29 EAST GARFIELD PARK 21 EAST GARFIELD PARK 21 EAST GARFIELD PARK 22 EAST GARFIELD PARK 23 EAST GARFIELD PARK 24 EAST GARFIELD PARK 25 EAST GARFIELD PARK 26 EAST GARFIELD PARK 27 EAST GARFIELD PARK 28 HUMBOLDT PARK 29 HUMBOLDT PARK 21 HUMBOLDT PARK 21 HUMBOLDT PARK 22 EAST GARFIELD PARK 23 HUMBOLDT PARK 24 HUMBOLDT PARK 25 NEAR WEST SIDE 26 NEAR WEST SIDE 27 NEAR WEST SIDE 28 NEAR WEST SIDE 27 NEAR WEST | Unverified | 2/18/1986 - 12/2/1974 - 2/27/2019 - - 5/29/1969 - |
| 12-07-319-017-0000 16-12-427-028-0000 16-12-427-054-0000 16-12-427-052-0000 16-13-205-027-0000 16-13-205-027-0000 16-13-33-005-0000 16-12-332-001-0000 16-12-312-019-0000 16-12-312-019-0000 16-12-312-019-0000 16-13-316-008-0000 16-13-316-008-0000 16-12-316-008-0000 16-12-316-008-0000 16-12-316-008-0000 16-12-310-008-0000 16-12-310-008-0000 16-12-310-008-0000 16-12-310-008-0000 16-13-216-009-0000 16-11-218-008-0000 16-11-218-008-0000 16-11-218-018-0000 16-11-218-018-0000 16-11-218-018-0000 16-11-218-018-0000 16-11-218-018-0000 16-11-218-018-0000 16-11-218-018-0000 16-11-218-018-0000 16-11-218-018-0000 16-11-218-018-0000 16-11-218-018-0000 16-11-218-018-0000 16-11-218-018-0000 16-11-218-018-0000 16-11-218-018-0000 16-11-218-018-0000 16-11-218-018-0000 16-11-218-018-0000 16-11-218-018-0000 16-11-218-018-0000 16-11-218-018-0000 16-11-218-018-0000 16-11-218-018-0000 16-11-218-018-0000 16-11-218-018-0000 16-11-218-018-0000 16-11-218-018-0000 16-11-218-018-0000 16-11-218-018-0000 | 2847 W MADISON ST 2001 W LAKE ST 2618 W MADISON ST 22 N CAMPBELL AVE 2547 W WARREN BLVD 2634 W WILCOX ST 2654 W ADAMS ST 139 N MOZART ST 131 N MOZART ST 131 N MOZART ST 3124 W LAKE ST 218 N ALBANY AVE 2939 W FIFTH AVE 2534 W WASHINGTON BLVD 2943 W ADAMS ST 2536 W MAYPOLE AVE 2934 W MADISON ST 2932 W MADISON ST 2932 W MADISON ST 2932 W JAKE ST 2741 W JACKSON BLVD 2737 W JACKSON BLVD 3128 W WALNUT ST 639 N TRUMBULL AVE 3154 W WALNUT ST 3156 W LAKE ST 3314 W OHIO ST 550 N TRUMBULL AVE 2912 W VAN BUREN ST 2563 W LAKE ST 3514 W CALES ST 5515 N TRUMBULL AVE 2912 W VAN BUREN ST 2563 W LAKE ST 651 N TRUMBULL AVE 2912 W VAN BUREN ST 2564 W LAKE ST 651 N TRUMBULL AVE 2912 W WAYPOLE AVE 1666 W MADISON ST 3146 W WARPER BLVD 3123 W LAKE ST 3146 W WARPER BLVD 3123 W LAKE ST 3146 W WARPER BLVD 3123 W LAKE ST | Owned by City | C1-2 C1-2 C1-2 C2-2 M1-1 RT-4 M1-2 M1-2 M1-2 RT-4 RT-4 C1-2 M1-1 RT-4 PMD 4 C1-2 PMD 4 RT-4 RT-4 RT-4 RT-4 RT-4 RT-4 RT-4 RT- | 27 EAST GARFIELD PARK 27 EAST GARRIELD PARK 27 NEAR WEST SIDE 27 EAST GARFIELD PARK 27 EAST GARFIELD PARK 27 EAST GARFIELD PARK 28 EAST GARFIELD PARK 29 EAST GARFIELD PARK 20 EAST GARFIELD PARK 21 EAST GARFIELD PARK 22 EAST GARFIELD PARK 23 NEAR WEST SIDE 24 EAST GARFIELD PARK 25 NEAR WEST SIDE 26 EAST GARFIELD PARK 27 EAST GARFIELD PARK 28 EAST GARFIELD PARK 29 EAST GARFIELD PARK 21 EAST GARFIELD PARK 21 EAST GARFIELD PARK 22 EAST GARFIELD PARK 23 EAST GARFIELD PARK 24 EAST GARFIELD PARK 25 EAST GARFIELD PARK 26 EAST GARFIELD PARK 27 EAST GARFIELD PARK 28 EAST GARFIELD PARK 29 EAST GARFIELD PARK 21 EAST GARFIELD PARK 21 EAST GARFIELD PARK 22 EAST GARFIELD PARK 23 EAST GARFIELD PARK 24 EAST GARFIELD PARK 26 EAST GARFIELD PARK 27 EAST GARFIELD PARK 28 EAST GARFIELD PARK 29 EAST GARFIELD PARK 21 EAST GARFIELD PARK 21 EAST GARFIELD PARK 22 EAST GARFIELD PARK 23 EAST GARFIELD PARK 24 EAST GARFIELD PARK 25 EAST GARFIELD PARK 26 EAST GARFIELD PARK 27 EAST GARFIELD PARK 28 EAST GARFIELD PARK 28 EAST GARFIELD PARK 29 EAST GARFIELD PARK 21 EAST GARFIELD PARK 22 EAST GARFIELD PARK 23 EAST GARFIELD PARK 24 EAST GARFIELD PARK 25 EAST GARFIELD PARK 26 EAST GARFIELD PARK 27 EAST GARFIELD PARK 28 EAST GARFIELD PARK 29 EAST GARFIELD PARK 21 EAST GARFIELD PARK 22 EAST GARFIELD PARK 21 EAST GARFIELD PARK 22 EAST GARFIELD PARK 23 EAST GARFIELD PARK 24 EAST GARFIELD PARK 25 EAST GARFIELD PARK 26 EAST GARFIELD PARK 27 EAST GARFIELD PARK | Unverified | 2/18/1986 - 12/2/1974 - 2/27/2019 - - 5/29/1969 - |
| 12-07-319-017-0000 16-12-427-028-0000 16-12-427-054-0000 16-12-427-062-0000 16-13-205-027-0000 16-13-205-027-0000 16-13-338-001-0000 16-12-312-019-0000 16-12-312-019-0000 16-12-312-019-0000 16-13-3116-008-0000 16-13-3116-008-0000 16-12-312-038-0000 16-12-312-038-0000 16-12-313-035-0000 16-12-313-035-0000 16-12-313-035-0000 16-13-3116-008-0000 16-13-3116-008-0000 16-13-3116-008-0000 16-13-3116-008-0000 16-13-3116-008-0000 16-13-3116-008-0000 16-13-3116-008-0000 16-13-3118-008-0000 16-13-3118-008-0000 16-13-3118-008-0000 16-11-2118-018-0000 16-11-218-018-00000 16-11-218-018-00000 16-11-218-018-00000 16-11-218-018-00000 16-11-218-018-000000 16-11-218-018-0000000000000000000000000000 | 2847 W MADISON ST 2001 W LAKE ST 2618 W MADISON ST 22 N CAMPBELL AVE 2547 W WARREN BLVD 2654 W WILCOX ST 2654 W ADAMS ST 139 N MOZART ST 131 N MOZART ST 1311 N MOZART ST 13124 W LAKE ST 2118 A LLBANY AVE 2939 W FIFTH AVE 2534 W WASHINGTON BLVD 2943 W ADAMS ST 2536 W MAYPOLE AVE 2934 W MADISON ST 2536 W MAYPOLE AVE 2934 W MADISON ST 2549 W LAKE ST 2741 W JACKSON BLVD 3128 W WALNUT ST 3156 W LAKE ST 3156 W LAKE ST 3156 W LAKE ST 3156 W LAKE ST 3563 W LAKE ST 3563 W LAKE ST 3563 W LAKE ST 3564 W LAKE ST 3564 W LAKE ST 3565 W MAYPOLE AVE 1666 W MADISON ST 3146 W WARREN BLVD 3123 W LAKE ST | Owned by City | C1-2 C1-2 C2-2 M1-1 RT-4 M1-2 M1-2 M1-2 M1-2 RT-4 RT-4 C1-2 M1-1 RT-4 PMD 4 C1-2 C1-2 PMD 4 RT-4 RT-4 RT-4 RT-4 RT-4 RT-4 RT-4 RT- | 27 EAST GARFIELD PARK 27 EAST GARFIELD PARK 27 NEAR WEST SIDE 27 EAST GARFIELD PARK 27 NEAR WEST SIDE 27 EAST GARFIELD PARK 27 NEAR WEST SIDE 28 EAST GARFIELD PARK 27 EAST GARFIELD PARK 28 EAST GARFIELD PARK 29 EAST GARFIELD PARK 21 EAST GARFIELD PARK 21 EAST GARFIELD PARK 22 EAST GARFIELD PARK 23 EAST GARFIELD PARK 24 EAST GARFIELD PARK 25 EAST GARFIELD PARK 26 EAST GARFIELD PARK 27 EAST GARFIELD PARK 28 HUMBOLDT PARK 29 HUMBOLDT PARK 21 HUMBOLDT PARK 21 HUMBOLDT PARK 22 EAST GARFIELD PARK 23 HUMBOLDT PARK 24 HUMBOLDT PARK 25 NEAR WEST SIDE 26 NEAR WEST SIDE 27 NEAR WEST SIDE 28 NEAR WEST SIDE 27 NEAR WEST | Unverified | 2/18/1986 - 12/2/1974 - 2/27/2019 - - 5/29/1969 - |

| 16-11-209-028-0000 16-11-131-024-0000 | 628 N ST LOUIS AVE 407 N RIDGEWAY AVE | Owned by City - Owned by City - | RS-3 RT-4 | 27 HUMBOLDT PARK 27 HUMBOLDT PARK | Unverified Unverified | |
|-------------------------------------------------------------------------------------------------------------------------------------------------------------------------------------------------------------------------------------------------------------------------------------------------------------------------------------------------------------------------------------------------------------------------------------------------------------------------------------------------------------------------------------------------------------------------------------------------------------------------------------------------------------------------------------------------------------------------------------------------------------------------------------------------------------------------------------------------------------------------------------------------------------------------------------------------------------------------------------------------------------------------------------------------------------------------------------------------------------------------------------------------------------------------------------------------------------------------------------------------------------------------------------------------------------------------------------------------------------------------------------------------------------------------------------------------------------------|--------------------------------------------------------------------------------------------------------------------------------------------------------------------------------------------------------------------------------------------------------------------------------------------------------------------------------------------------------------------------------------------------------------------------------------------------------------------------------------------------------------------------------------------------------------------------------------------------------------------------------------------------------------------------------------------------------------------------------------------------------------------------------------------------------------------------------------------------------------------------------------------------------------------------------------------------------------------------------------------------------------------------------------------------------------------------------------------------------------------------------------------------------------------------------------------------------------------------------------------------------------------------------------------------------------------------------------------------------------------------------------------------------------------------------------------------------------------------------------------------------------------------------------------------------------------------------------------------------------------------------------------------------------------------------------------------------------------------------------------------------------------------------------------------------------------------------------------------------------------------------------------------------------------------------------------------------------------------------------------------------------------------------------------------------------------------------------------------------------------------------|---------------------------------------------------------------------------------------------------------------------------------------------------------------------------------------------------------------------------------------------------------------------------------------------------------------------------------------------------------------------------------------------------------------------------------------------------------------------------------------------------------------------------------------------------------------------------------------------------------------------------------------------------------------------------------------------------------------------------------------------------------------------------------------------------------------------------------------------------------------------------------------------------------------------------------------------------------------------------------------------------------------------------------------------------------------------------------------------------------------------------------------------------------------------------------------------------------------------------------------------------------------------------------------------------------------------------------------------------------------------------------------------------------------------------------|-----------------------------------------------------------------------------------------------------------------------------------------------------------------------------------------------------------------------------------------------------------------------------------------|--------------------------------------------------------------------------------------------------------------------------------------------------------------------------------------------------------------------------------------------------------------------------------------------------------------------------------------------------------------------------------------------------------------------------------------------------------------------------------------------------------------------------------------------------------------------------------------------------------------------------------------------------------------------------------------------------------------------------------------------------------------------------------------------------------------------------------------------------------------------------------------------------------------------------------------------------------------------------------------------------------------------------------------------------------------------------------------------------------------------------------------------------------------------------------------------------------------------------------------------------------------------------------------------------------------------------------------------------------------------------------------------------------------------------------------------------------------------------------------------------------------------------------------------------------------------------------------------------------------------------------------------------------------------------------------------------------------------------------------------------------------------------------------------------------------------------------------------------------------------------------------------------------------------------------------------------------------------------------------------------------------------------------------------------------------------------------------------------------------------------------|--------------------------------------------------------------------------------------------------------------------------------------------------------------------------------------------------------------------------------------------------------------------------------------------------------------------------------------------------------------------------------------------------------------------------------------------------------------------------------------------------------------------------------------------------------------------------------------------------------------------------------------------------------------------------------------------------------------------------------------------------------------------------------------------------------------------------------------------------------------------------------------------------------------------------------------------------------------------------------------------------------------------------------------------------------------------------------------------------------------------------------------------------------------------------------------------------------------------------------------------------------------------------------------------------------------------------------------------------------------------------------------------------------------------------------------------------------------------------------------------------------------------------------------------------------------------------------------------------------------------------------------------------------------------------------------------------------------------------------------------------------------------------------------------------------------------------------------------------------------------------------------------------------------------------------------------------------------------------------------|--------------|
| 16-11-132-005-0000 | 3651 W FERDINAND ST | Owned by City - Owned by City - | RT-4 | 27 HUMBOLDT PARK | Partially Verified | 3/30/1972 - |
| 16-11-124-026-0000 | 501 N LAWNDALE AVE | Owned by City - | RT-4 | 27 HUMBOLDT PARK | Unverified | |
| 16-11-121-038-0000 | 500 N HAMLIN AVE | Owned by City - | RT-4 | 27 HUMBOLDT PARK | Unverified | |
| 16-11-121-036-0000 | 506 N HAMLIN AVE | Owned by City - | RT-4 | 27 HUMBOLDT PARK | Unverified | |
| 16-12-107-023-0000 | 524 N ALBANY AVE | Owned by City - | RS-3 | 27 HUMBOLDT PARK | Unverified | |
| 16-11-104-028-0000 | 3740 W HURON ST | Owned by City - | RT-4 | 27 HUMBOLDT PARK | Unverified | |
| 16-11-204-017-0000 | 713 N HOMAN AVE | Owned by City - | RS-3 | 27 HUMBOLDT PARK | Unverified | |
| 16-11-223-003-0000 | 545 N SAWYER AVE | Owned by City - | RT-4 | 27 HUMBOLDT PARK | Partially Verified | 11/23/1981 - |
| 16-11-116-015-0000 | 615 N LAWNDALE AVE | Owned by City - | RT-4 | 27 HUMBOLDT PARK | Unverified | |
| 16-11-113-022-0000 | 621 N AVERS AVE | Owned by City - | RS-3 | 27 HUMBOLDT PARK | Unverified | - |
| 16-13-223-005-0000 | 2743 W GLADYS AVE | Owned by City - | RT-4 | 27 EAST GARFIELD PARK | Verified | 11/19/1998 - |
| 16-02-330-027-0000 | 836 N LAWNDALE AVE | Owned by City - | RS-3 | 27 HUMBOLDT PARK 27 HUMBOLDT PARK | Unverified | - |
| 16-02-415-008-0000 16-02-421-016-0000 | 937 N CENTRAL PARK AVE 821 N ST LOUIS AVE | Owned by City - | RS-3 RS-3 | 27 HUMBOLDT PARK | Unverified Unverified | |
| 16-02-421-016-0000 | 3131 W WASHINGTON BLVD | Owned by City - Owned by City - | RM-5 | 27 EAST GARFIELD PARK | Verified | 7/29/1998 - |
| 16-12-311-055-0000 | 2854 W WALNUT ST | Owned by City - | RT-4 | 27 EAST GARFIELD PARK | Partially Verified | 9/30/1971 - |
| 16-12-416-032-0000 | 2554 W MAYPOLE AVE | Owned by City - | PMD 4 | 27 NEAR WEST SIDE | Partially Verified | 4/24/1968 - |
| 16-12-416-028-0000 | 2564 W MAYPOLE AVE | Owned by City - | PMD 4 | 27 NEAR WEST SIDE | Partially Verified | 5/30/2006 - |
| 16-02-304-015-0000 | 1131 N HAMLIN AVE | Owned by City - | RS-3 | 27 HUMBOLDT PARK | Unverified | |
| 17-18-113-013-0000 | 2341 W ADAMS ST | Owned by City - | RM-5 | 27 NEAR WEST SIDE | Verified | 7/18/2014 - |
| 17-18-113-027-0000 | 2303 W ADAMS ST | Owned by City - | RM-5 | 27 NEAR WEST SIDE | Verified | 7/15/1981 - |
| 16-12-306-028-0000 | 2946 W FULTON ST | Owned by City - | RT-4 | 27 EAST GARFIELD PARK | Verified | 6/7/1999 - |
| 16-13-108-017-0000 | 2919 W MONROE ST | Owned by City - | C1-2 | 27 EAST GARFIELD PARK | Unverified | - |
| 16-12-316-004-0000 | 2819 W WALNUT ST | Owned by City - | RT-4 | 27 EAST GARFIELD PARK | Unverified | - |
| 16-13-103-039-0000 | 2914 W FIFTH AVE | Owned by City - | C1-2 | 27 EAST GARFIELD PARK | Unverified | - |
| 16-13-216-002-0000 | 2755 W JACKSON BLVD | Owned by City - | RT-4 | 27 EAST GARFIELD PARK | Unverified | - |
| 16-13-202-003-0000 | 2557 W MADISON ST | Owned by City - | C1-2 | 27 NEAR WEST SIDE | Unverified | |
| 17-18-219-002-0000 | 1823 W ADAMS ST | Owned by City - | B3-1 | 27 NEAR WEST SIDE | Unverified | - |
| 16-12-320-009-0000 | 3011 W LAKE ST | Owned by City - | M1-2 | 27 EAST GARFIELD PARK | Verified | 2/13/2001 - |
| 16-12-322-007-0000 | 2841 W LAKE ST | Owned by City - | M1-2 | 27 EAST GARFIELD PARK | Unverified | - |
| 16-12-419-006-0000 | 2567 W MAYPOLE AVE | Owned by City - | M1-1 | 27 NEAR WEST SIDE 27 EAST GARFIELD PARK | Unverified | - |
| 16-13-209-012-0000 | 2631 W WILCOX ST | Owned by City - Owned by City - | M1-2 | | Unverified Unverified | |
| 16-13-209-018-0000 16-12-312-014-0000 | 2609 W WILCOX ST 3132 W LAKE ST | Owned by City - Owned by City - | PD 843 M1-3 | 27 EAST GARFIELD PARK 27 EAST GARFIELD PARK | Unverified | - |
| 16-12-416-019-0000 | 2517 W LAKE ST | Owned by City - | PMD 4 | 27 NEAR WEST SIDE | Unverified | |
| 16-12-427-071-0000 | 2551 W WARREN BLVD | Owned by City - | C2-2 | 27 NEAR WEST SIDE | Partially Verified | 6/7/1979 - |
| 16-12-416-037-0000 | 2538 W MAYPOLE AVE | Owned by City - | PMD 4 | 27 NEAR WEST SIDE | Partially Verified | 7/15/2004 - |
| 17-18-113-024-0000 | 2309 W ADAMS ST | Owned by City - | RM-5 | 27 NEAR WEST SIDE | Verified | 10/29/1970 - |
| 17-18-113-028-0000 | 2301 W ADAMS ST | Owned by City - | RM-5 | 27 NEAR WEST SIDE | Verified | 11/17/1978 - |
| 16-12-326-004-0000 | 2955 W WASHINGTON BLVD | Owned by City - | RT-4 | 27 EAST GARFIELD PARK | Verified | 8/27/1998 - |
| 16-12-416-006-0000 | 2559 W LAKE ST | Owned by City - | PMD 4 | 27 NEAR WEST SIDE | Unverified | - |
| 16-13-108-015-0000 | 2931 W FIFTH AVE | Owned by City - | C1-2 | 27 EAST GARFIELD PARK | Unverified | - |
| 16-11-223-004-0000 | 543 N SAWYER AVE | Owned by City - | RT-4 | 27 HUMBOLDT PARK | Unverified | |
| 16-12-416-035-0000 | 2544 W MAYPOLE AVE | Owned by City - | PMD 4 | 27 NEAR WEST SIDE | Unverified | - |
| 16-12-416-023-0000 | 2507 W LAKE ST | Owned by City - | PMD 4 | 27 NEAR WEST SIDE | Unverified | - |
| 16-11-219-019-0000 | 528 N HOMAN AVE | Owned by City - | RT-4 | 27 HUMBOLDT PARK | Verified | 5/9/2016 - |
| 16-12-317-002-0000 | 135 N KEDZIE AVE | Owned by City - | C3-1 | 27 EAST GARFIELD PARK | Unverified | |
| 16-12-317-006-0000 | 3141 W LAKE ST | Owned by City - | C3-1 | 27 EAST GARFIELD PARK | Unverified | - |
| 17-07-429-005-0000 | | | | | | |
| | 1707 W WASHINGTON BLVD | Owned by City - | C1-2 | 27 NEAR WEST SIDE | Unverified | - |
| 17-07-327-014-0000 | 2011 W WASHINGTON BLVD | Owned by City - | RT-4 | 27 NEAR WEST SIDE | Partially Verified | |
| 17-07-327-014-0000 16-11-124-043-0000 | 2011 W WASHINGTON BLVD 506 N MONTICELLO AVE | Owned by City - Owned by City Y | RT-4 RT-4 | 27 NEAR WEST SIDE 27 HUMBOLDT PARK | Partially Verified Verified | 12/20/2018 - |
| 17-07-327-014-0000 16-11-124-043-0000 16-11-211-007-0000 | 2011 W WASHINGTON BLVD 506 N MONTICELLO AVE 637 N TRUMBULL AVE | Owned by City - Owned by City Y Owned by City - | RT-4 RT-4 RS-3 | 27 NEAR WEST SIDE 27 HUMBOLDT PARK 27 HUMBOLDT PARK | Partially Verified Verified Unverified | 12/20/2018 - |
| 17-07-327-014-0000 16-11-124-043-0000 16-11-211-007-0000 16-11-131-022-0000 | 2011 W WASHINGTON BLVD 506 N MONTICELLO AVE 637 N TRUMBULL AVE 411 N RIDGEWAY AVE | Owned by City - Owned by City Y Owned by City - Owned by City - | RT-4 RT-4 RS-3 RT-4 | 27 NEAR WEST SIDE 27 HUMBOLDT PARK 27 HUMBOLDT PARK 27 HUMBOLDT PARK | Partially Verified Verified Unverified Unverified | 12/20/2018 - |
| 17-07-327-014-0000 16-11-124-043-0000 16-11-211-007-0000 16-11-131-022-0000 16-11-131-043-0000 | 2011 W WASHINGTON BLVD 506 N MONTICELLO AVE 637 N TRUMBULL AVE 411 N RIDGEWAY AVE 416 N LAWNDALE AVE | Owned by City - Owned by City Y Owned by City - Owned by City - Owned by City - | RT-4 RT-4 RS-3 RT-4 RT-4 | 27 NEAR WEST SIDE 27 HUMBOLDT PARK 27 HUMBOLDT PARK 27 HUMBOLDT PARK 27 HUMBOLDT PARK | Partially Verified Verified Unverified Unverified Unverified | 12/20/2018 - |
| 17-07-327-014-0000 16-11-124-043-0000 16-11-211-007-0000 16-11-131-022-0000 16-11-131-043-0000 16-12-109-018-0000 | 2011 W WASHINGTON BLVD 506 N MONTICELLO AVE 637 N TRUMBULL AVE 411 N RIDGEWAY AVE 416 N LAWNDALE AVE 428 N TROY ST | Owned by City - Owned by City Y Owned by City - Owned by City - Owned by City - Owned by City - | RT-4 RT-4 RS-3 RT-4 RT-4 RS-3 | 27 NEAR WEST SIDE 27 HUMBOLDT PARK | Partially Verified Verified Unverified Unverified Unverified Unverified | |
| 17-07-327-014-0000 16-11-124-043-0000 16-11-211-007-0000 16-11-131-022-0000 16-11-131-043-0000 | 2011 W WASHINGTON BLVD 506 N MONTICELLO AVE 637 N TRUMBULL AVE 411 N RIDGEWAY AVE 416 N LAWNDALE AVE | Owned by City - Owned by City Y Owned by City - | RT-4 RT-4 RS-3 RT-4 RT-4 | 27 NEAR WEST SIDE 27 HUMBOLDT PARK 27 HUMBOLDT PARK 27 HUMBOLDT PARK 27 HUMBOLDT PARK | Partially Verified Verified Unverified Unverified Unverified | 12/20/2018 |
| 17-07-327-014-0000 16-11-124-043-0000 16-11-211-007-0000 16-11-131-022-0000 16-11-131-043-0000 16-12-109-018-0000 16-11-124-007-0000 | 2011 W WASHINGTON BLVD 506 N MONTICELLO AVE 637 N TRUMBULL AVE 411 N RIDGEWAY AVE 416 N LAWNDALE AVE 428 N TROY 5T 549 N LAWNDALE AVE | Owned by City - Owned by City Y Owned by City - | RT-4 RS-3 RT-4 RT-4 RS-3 RT-4 | 27 NEAR WEST SIDE 27 HUMBOLDT PARK | Partially Verified Verified Unverified Unverified Unverified Unverified Verified | |
| 17-07-327-014-0000 16-11-124-043-0000 16-11-211-007-0000 16-11-131-022-0000 16-11-131-043-0000 16-12-109-018-0000 16-11-124-007-0000 16-11-104-029-0000 | 2011 W WASHINGTON BLVD 506 N MONTICELLO AVE 637 N TRUMBULL AVE 411 N RIDGEWAY AVE 416 N LAWNDALE AVE 428 N TROY ST 499 N LAWNDALE AVE 3738 W HURON ST | Owned by City - Owned by City Y Owned by City - | RT-4 RT-4 RS-3 RT-4 RT-4 RS-3 RT-4 RT-4 | 27 NEAR WEST SIDE 27 HUMBOLDT PARK | Partially Verified Verified Unverified Unverified Unverified Unverified Verified Unverified | |
| 17-07-327-014-0000 16-11-124-043-0000 16-11-211-007-0000 16-11-131-022-0000 16-11-131-043-0000 16-12-109-018-0000 16-11-104-029-0000 16-11-103-028-0000 | 2011 W WASHINGTON BLVD 506 N MONTICELLO AVE 637 N TRUMBULL AVE 411 N RIDGEWAY AVE 416 N LAWNDALE AVE 428 N TROY ST 549 N LAWNDALE AVE 3738 W HURON ST 726 N HAMLIN AVE | Owned by City - Owned by City Y Owned by City - | RT-4 RT-4 RS-3 RT-4 RT-4 RS-3 RT-4 RT-4 | 27 NEAR WEST SIDE 27 HUMBOLDT PARK | Partially Verified Verified Unverified Unverified Unverified Unverified Verified Unverified Unverified | |
| 17-07-327-014-0000 16-11-124-043-0000 16-11-107-00000 16-11-131-022-0000 16-11-131-043-0000 16-11-134-043-0000 16-11-124-007-0000 16-11-104-029-0000 16-11-104-029-0000 16-11-101-024-0000 | 2011 W WASHINGTON BLVD 506 N MONTICELLO AVE 637 N TRUMBULL AVE 411 N RIDGEWAY AVE 416 N LAWNDALE AVE 428 N TROY ST 549 N LAWNDALE AVE 3738 W HURON ST 726 N HAMLIN AVE 738 N ST LOUIS AVE | Owned by City - Owned by City Y Owned by City - | RT-4 RT-4 RS-3 RT-4 RT-4 RS-3 RT-4 RT-4 RT-4 RS-3 B3-1 RT-4 | 27 NEAR WEST SIDE 27 HUMBOLDT PARK | Partially Verified Verified Unverified Unverified Unverified Unverified Verified Verified Unverified Unverified Unverified Unverified Unverified Unverified Unverified Unverified | |
| 17-07-327-014-0000 16-11-124-043-0000 16-11-121-007-0000 16-11-131-022-0000 16-11-131-043-0000 16-11-131-043-0000 16-11-124-007-0000 16-11-104-029-0000 16-11-104-029-0000 16-11-201-024-0000 16-11-201-024-0000 16-11-104-104-0000 16-11-104-104-10000 16-11-107-01-10000000 16-11-107-01-000000000000000000000000000 | 2011 W WASHINGTON BLVD 506 N MONTICELLO AVE 637 N TRUMBULL AVE 411 N RIDGEWAY AVE 416 N LAWNDALE AVE 428 N TROY ST 549 N LAWNDALE AVE 3738 W HURON ST 726 N HAMLIN AVE 738 N ST LOUIS AVE 3501 W CHICAGO AVE 600 N CENTRAL PARK AVE 615 N KEDZIE AVE | Owned by City - | RT-4 RT-4 RS-3 RT-4 RT-4 RS-3 RT-4 RT-4 RS-3 B3-1 RT-4 C1-1 | 27 NEAR WEST SIDE 27 HUMBOLDT PARK | Partially Verified Verified Unverified Unverified Unverified Unverified Verified Verified Unverified Unverified Unverified Unverified Unverified Unverified Unverified Unverified | |
| 17-07-327-014-0000 16-11-124-043-0000 16-11-131-007-0000 16-11-131-043-0000 16-11-131-043-0000 16-11-131-043-0000 16-11-104-0000 16-11-104-029-0000 16-11-104-029-0000 16-11-101-009-0000 16-11-101-009-0000 16-11-101-009-0000 16-11-101-009-0000 16-11-101-001-00000 16-11-101-001-00000 16-11-101-001-00000 | 2011 W WASHINGTON BLVD 506 M MONTICELLO AVE 637 N TRUMBULL AVE 411 N RIDGEWAY AVE 416 N LAWNDALE AVE 428 N TROY ST 49 N LAWNDALE AVE 3738 W HURON ST 726 N HAMLIN AVE 3738 N ST LOUIS AVE 3501 W CHICAGO AVE 600 N CENTRAL PARK AVE 615 N KEDZIE AVE 619 N TROY ST | Owned by City - | RT-4 RT-4 RS-3 RT-4 RS-3 RT-4 RT-4 RT-4 RS-3 B3-1 RT-4 C1-1 RS-3 | 27 NEAR WEST SIDE 27 HUMBOLDT PARK | Partially Verified Verified Unverified | |
| 17-07-327-014-0000 16-11-124-043-0000 16-11-121-007-0000 16-11-131-022-0000 16-11-131-043-0000 16-11-104-029-0000 16-11-104-029-0000 16-11-104-029-0000 16-11-201-0024-0000 16-11-201-009-0000 16-11-101-001-00000 16-11-101-001-00000 16-11-101-001-00000 16-11-101-001-00000 16-11-111-001-00000 16-11-111-001-00000 16-11-111-001-00000 16-11-111-001-00000 | 2011 W WASHINGTON BLVD 506 N MONTICELLO AVE 637 N TRUMBULL AVE 411 N RIDGEWAY AVE 416 N LAWNDALE AVE 428 N TROY ST 549 N LAWNDALE AVE 3738 W HURON ST 726 N HAMLIN AVE 738 N ST LOUIS AVE 600 N CENTRAL PARK AVE 615 N KEDZIE AVE 619 N TROY ST 628 N RIDGEWAY AVE | Owned by City - | RT-4 RT-4 RS-3 RT-4 RT-4 RS-3 RT-4 RT-4 RS-3 B3-1 RT-4 C1-1 RS-3 RT-4 | 27 NEAR WEST SIDE 27 HUMBOLDT PARK | Partially Verified Verified Unverified Unverified Unverified Unverified Verified Unverified | |
| 17-07-327-014-0000 16-11-124-043-0000 16-11-121-007-0000 16-11-131-043-0000 16-11-131-043-0000 16-11-131-043-0000 16-11-131-043-0000 16-11-104-029-0000 16-11-104-029-0000 16-11-201-024-0000 16-11-201-009-0000 16-11-201-009-0000 16-11-104-103-0000 16-11-103-019-0000 16-11-103-019-0000 16-11-103-019-0000 16-11-108-012-0000 16-11-108-012-0000 | 2011 W WASHINGTON BLVD 506 N MONTICELLO AVE 637 N TRUMBULL AVE 411 N RIDGEWAY AVE 416 N LAWNDALE AVE 428 N TROY ST 549 N LAWNDALE AVE 3738 W HURON ST 726 N HAMILIN AVE 738 N ST LOUIS AVE 3501 W CHICAGO AVE 600 N CENTRAL PARK AVE 615 N KEDZIE AVE 619 N TROY ST 628 N RIDGEWAY AVE 525 N ALBANY AVE | Owned by City Y Owned by City Y Owned by City - | RT-4 RT-4 RS-3 RT-4 RS-3 RT-4 RT-4 RT-4 RS-3 B3-1 RT-4 C1-1 RS-3 RT-4 | 27 NEAR WEST SIDE 27 HUMBOLDT PARK | Partially Verified Verified Unverified Unverified Unverified Unverified Verified Unverified | - 9/1/1977 |
| 17-07-327-014-0000 16-11-124-043-0000 16-11-124-043-0000 16-11-131-022-0000 16-11-131-043-0000 16-11-131-043-0000 16-11-104-019-0000 16-11-104-029-0000 16-11-104-029-0000 16-11-101-024-0000 16-11-201-024-0000 16-11-101-01 | 2011 W WASHINGTON BLVD 506 N MONTICELLO AVE 637 N TRUMBULL AVE 411 N RIDGEWAY AVE 416 N LAWNDALE AVE 428 N TROY ST 549 N LAWNDALE AVE 3738 W HURON ST 726 N HAMLIN AVE 738 N ST LOUIS AVE 5501 W CHICAGO AVE 600 N CENTRAL PARK AVE 615 N KEDZIE AVE 619 N TROY ST 628 N RIDGEWAY AVE 525 N ALBANY AVE 2943 W FULTON ST | Owned by City - | RT-4 RT-4 RS-3 RT-4 RT-4 RS-3 RT-4 RT-4 RS-3 B3-1 RT-4 C1-1 RS-3 RT-4 RS-3 RT-4 | 27 NEAR WEST SIDE 27 HUMBOLDT PARK 27 HU | Partially Verified Verified Unverified Unverified Unverified Unverified Verified Unverified Verified Verified Verified | |
| 17-07-327-014-0000 16-11-124-043-0000 16-11-121-007-0000 16-11-131-022-0000 16-11-131-043-0000 16-11-134-007-0000 16-11-104-029-0000 16-11-104-029-0000 16-11-201-009-0000 16-11-201-009-0000 16-11-201-009-0000 16-11-103-018-0000 16-11-108-019-0000 16-11-1108-019-0000 16-11-108-019-0000 16-11-108-019-0000 16-11-108-019-0000 16-11-108-019-0000 16-11-108-019-0000 16-11-108-019-0000 16-11-108-019-0000 16-11-108-019-0000 16-11-108-019-00000 17-05-201-010-0000 | 2011 W WASHINGTON BLVD 506 N MONTICELLO AVE 637 N TRUMBULL AVE 411 N RIDGEWAY AVE 416 N LAWNDALE AVE 428 N TROY ST 549 N LAWNDALE AVE 3738 W HURON ST 726 N HAMLIN AVE 738 N ST LOUIS AVE 500 N CENTRAL PARK AVE 615 N KEDZIE AVE 619 N TROY ST 628 N RIDGEWAY AVE 525 N ALBANY AVE 2943 W FULTON ST | Owned by City - | RT-4 RT-4 RS-3 RT-4 RS-3 RT-4 RT-4 RS-3 B3-1 RT-4 C1-1 RS-3 RT-4 RS-3 RT-4 RS-3 | 27 NEAR WEST SIDE 27 HUMBOLDT PARK 27 HU | Partially Verified Verified Unverified Unverified Unverified Unverified Verified Unverified | 9/1/1977 |
| 17-07-327-014-0000 16-11-124-043-0000 16-11-121-007-0000 16-11-131-022-0000 16-11-131-043-0000 16-11-131-043-0000 16-11-131-043-0000 16-11-104-029-0000 16-11-104-029-0000 16-11-201-024-0000 16-11-201-024-0000 16-11-201-009-0000 16-12-103-019-0000 16-12-103-019-0000 16-12-103-019-0000 16-12-103-019-0000 16-12-103-019-0000 16-12-103-019-0000 16-12-103-019-0000 16-12-103-019-0000 16-13-103-019-0000 16-13-103-019-0000 16-13-103-019-0000 16-13-103-019-0000 16-13-103-019-0000 17-05-201-010-00000 17-05-201-010-00000 17-05-201-010-00000 | 2011 W WASHINGTON BLVD 506 N MONTICELLO AVE 637 N TRUMBULL AVE 411 N RIDGEWAY AVE 416 N LAWNIDALE AVE 428 N TROY ST 549 N LAWNIDALE AVE 7378 W HURON ST 726 N HAMILIN AVE 738 N ST LOUIS AVE 3501 W CHICAGO AVE 600 N CENTRAL PARK AVE 615 N KEDZIE AVE 619 N TROY ST 628 N RIDGEWAY AVE 525 N ALBANY AVE 2943 W FULTON ST 1220 N NORTH BRANCH ST 2059 W MADISON ST | Owned by City - | RT-4 RT-4 RT-4 RT-4 RT-4 RT-4 RT-4 RT-4 | 27 NEAR WEST SIDE 27 HUMBOLDT PARK 27 HAT PARK 27 HUMBOLDT PARK 27 HAT PARK 27 HUMBOLDT PARK 27 HAT PA | Partially Verified Verified Unverified Unverified Unverified Unverified Verified Unverified Verified Verified Verified Verified | - 9/1/1977 |
| 17-07-327-014-0000 16-11-124-043-0000 16-11-131-007-0000 16-11-131-043-0000 16-11-131-043-0000 16-11-131-043-0000 16-11-104-019-0000 16-11-104-029-0000 16-11-104-029-0000 16-11-101-024-0000 16-11-201-024-0000 16-11-201-009-0000 16-11-117-041-0000 16-12-103-019-0000 16-11-114-032-0000 16-12-103-019-0000 16-12-103-019-0000 16-12-103-019-0000 16-12-103-019-0000 16-12-103-019-0000 17-07-327-000000 17-07-327-020-0000 | 2011 W WASHINGTON BLVD 506 M MONTICELLO AVE 637 N TRUMBULL AVE 411 N RIDGEWAY AVE 416 N LAWNDALE AVE 428 N TROY ST 549 N LAWNDALE AVE 3738 W HURON ST 726 N HAMLIN AVE 738 N ST LOUIS AVE 5501 W CHICAGO AVE 600 N CENTRAL PARK AVE 615 N KEDZIE AVE 619 N TROY ST 628 N RIDGEWAY AVE 525 N ALBANY AVE 2943 W FULTON ST 1220 N NORTH BRANCH ST 2059 W MADISON ST 2059 W WADRISON ST 2054 W WARREN BLVD | Owned by City - | RT-4 RT-4 RS-3 RT-4 RT-4 RT-4 RT-4 RT-4 RT-4 RT-6 RT-1 RS-3 RS-1 RT-1 RS-3 RT-4 PMD 3 RT-4 PMD 3 RT-4 | 27 NEAR WEST SIDE 27 HUMBOLDT PARK 27 HU | Partially Verified Verified Unverified Unverified Unverified Unverified Verified Unverified Verified Partially Verified Partially Verified | 9/1/1977 |
| 17-07-327-014-0000 16-11-124-043-0000 16-11-124-043-0000 16-11-131-027-0000 16-11-131-043-0000 16-11-131-043-0000 16-11-104-029-0000 16-11-104-029-0000 16-11-104-029-0000 16-11-201-024-0000 16-11-201-024-0000 16-11-201-024-0000 16-11-117-041-0000 16-12-102-012-0000 16-11-114-032-0000 16-12-103-019-0000 16-12-103-019-0000 16-11-118-103-0000 17-18-103-023-0000 17-05-201-010-0000 17-18-103-023-0000 17-07-327-020-0000 17-18-103-023-0000 17-18-103-023-0000 17-18-103-023-0000 | 2011 W WASHINGTON BLVD 506 N MONTICELLO AVE 637 N TRUMBULL AVE 411 N RIDGEWAY AVE 416 N LAWNDALE AVE 428 N TROY ST 549 N LAWNDALE AVE 3738 W HURON ST 726 N HAMILIN AVE 738 N ST LOUIS AVE 615 N KEDZIE AVE 615 N KEDZIE AVE 619 N TROY ST 628 N RIDGEWAY AVE 525 N ALBANY AVE 2943 W FULTON ST 1220 N NORTH BRANCH ST 2054 W WARREN BLVD 2126 W MADISON ST | Owned by City - | RT-4 RT-4 RT-4 RT-4 RT-4 RT-4 RT-4 RT-4 | 27 NEAR WEST SIDE 27 HUMBOLDT PARK 27 HU | Partially Verified Verified Unverified Unverified Unverified Unverified Verified Unverified Verified Unverified Verified Partially Verified Partially Verified | 9/1/1977 |
| 17-07-327-014-0000 16-11-124-043-0000 16-11-131-007-0000 16-11-131-043-0000 16-11-131-043-0000 16-11-131-043-0000 16-11-104-019-0000 16-11-104-029-0000 16-11-104-029-0000 16-11-101-024-0000 16-11-201-024-0000 16-11-201-009-0000 16-11-117-041-0000 16-12-103-019-0000 16-11-114-032-0000 16-12-103-019-0000 16-12-103-019-0000 16-12-103-019-0000 16-12-103-019-0000 16-12-103-019-0000 17-07-327-000000 17-07-327-020-0000 | 2011 W WASHINGTON BLVD 506 M MONTICELLO AVE 637 N TRUMBULL AVE 411 N RIDGEWAY AVE 416 N LAWNDALE AVE 428 N TROY ST 549 N LAWNDALE AVE 3738 W HURON ST 726 N HAMLIN AVE 738 N ST LOUIS AVE 5501 W CHICAGO AVE 600 N CENTRAL PARK AVE 615 N KEDZIE AVE 619 N TROY ST 628 N RIDGEWAY AVE 525 N ALBANY AVE 2943 W FULTON ST 1220 N NORTH BRANCH ST 2059 W MADISON ST 2059 W WADRISON ST 2054 W WARREN BLVD | Owned by City - | RT-4 RT-4 RT-4 RT-4 RT-4 RT-4 RT-4 RT-4 | 27 NEAR WEST SIDE 27 HUMBOLDT PARK 27 HAST RORTH SIDE 27 NEAR WEST SIDE | Partially Verified Verified Unverified Unverified Unverified Unverified Verified Unverified Verified Partially Verified Partially Verified | 9/1/1977 |
| 17-07-327-014-0000 16-11-124-043-0000 16-11-1210-007-0000 16-11-131-043-0000 16-11-131-043-0000 16-11-131-043-0000 16-11-131-043-0000 16-11-104-029-0000 16-11-104-029-0000 16-11-201-024-0000 16-11-201-009-0000 16-11-201-009-0000 16-12-103-019-0000 16-12-103-019-0000 16-12-103-019-0000 16-12-103-019-0000 16-12-103-019-0000 16-17-018-018-018-018-018-018-018-018-018-018 | 2011 W WASHINGTON BLVD 506 N MONTICELLO AVE 637 N TRUMBULL AVE 411 N RIDGEWAY AVE 416 N LAWNIDALE AVE 428 N TROY ST 549 N LAWNIDALE AVE 3738 W HURON ST 726 N HAMILIN AVE 738 N ST LOUIS AVE 3501 W CHICAGO AVE 600 N CENTRAL PARK AVE 615 N KEDZIE AVE 619 N TROY ST 628 N RIDGEWAY AVE 525 N ALBANY AVE 2943 W FULTON ST 1220 N NORTH BRANCH ST 2059 W MADISON ST 2054 W HAMILIN AVE | Owned by City - | RT-4 RT-4 RT-4 RT-4 RT-4 RT-4 RT-4 RT-4 | 27 NEAR WEST SIDE 27 HUMBOLDT PARK 27 HU | Partially Verified Verified Unverified Unverified Unverified Unverified Verified Unverified Verified | 9/1/1977 |
| 17-07-327-014-0000 16-11-124-043-0000 16-11-121-007-0000 16-11-131-022-0000 16-11-131-043-0000 16-11-131-043-0000 16-11-104-029-0000 16-11-104-029-0000 16-11-104-029-0000 16-11-104-029-0000 16-11-101-024-0000 16-11-101-009-0000 16-11-101-009-0000 16-11-114-032-0000 16-12-102-011-00000 16-11-114-032-0000 16-12-108-011-00000 16-12-108-011-00000 17-18-103-023-00000 17-18-103-023-00000 17-18-103-023-00000 17-18-103-023-00000 17-18-103-023-00000 17-18-103-023-00000 17-18-103-023-00000 17-18-103-023-00000 17-18-103-023-00000 17-18-103-023-00000 17-18-103-023-00000 17-18-103-023-00000 17-18-103-023-00000 17-18-103-023-00000 17-18-103-023-0000000000000000000000000000000 | 2011 W WASHINGTON BLVD 506 N MONTICELLO AVE 637 N TRUMBULL AVE 411 N RIDGEWAY AVE 416 N LAWNDALE AVE 428 N TROY ST 549 N LAWNDALE AVE 738 N HAWNDALE AVE 738 N HAWNDALE AVE 738 N ST LOUIS AVE 600 N CENTRAL PARK AVE 615 N KEDZIE AVE 619 N TROY ST 628 N RIDGEWAY AVE 525 N ALBANY AVE 9243 W FULTON ST 1220 N NORTH BRANCH ST 2054 W WADREN BLVD 2126 W MADISON ST 954 N HAMLIN AVE 939 N DRAKE AVE | Owned by City - | RT-4 RT-4 RT-4 RT-4 RT-4 RT-4 RT-4 RT-4 | 27 NEAR WEST SIDE 27 HUMBOLDT PARK 27 NEAR WEST SIDE 27 NEAR WEST SIDE 27 NEAR WEST SIDE 27 HUMBOLDT PARK | Partially Verified Verified Unverified Unverified Unverified Unverified Verified Unverified Verified Verified Verified Verified Verified Unverified Unverified Unverified Unverified Unverified Unverified Unverified Verified Partially Verified Partially Verified Unverified Unverified | 9/1/1977 |
| 17-07-327-014-0000 16-11-124-043-0000 16-11-121-007-0000 16-11-131-022-0000 16-11-131-043-0000 16-11-131-043-0000 16-11-134-007-0000 16-11-104-029-0000 16-11-104-029-0000 16-11-201-024-0000 16-11-201-024-0000 16-11-201-024-0000 16-11-103-019-0000 16-11-111-041-0000 16-11-114-032-0000 16-11-114-032-0000 16-11-114-032-0000 16-11-118-103-0000 17-07-327-020-0000 17-18-103-023-0000 17-07-327-020-0000 17-18-103-049-0000 16-02-310-018-0000 16-02-310-018-0000 16-02-416-007-0000 16-13-111-023-0000 | 2011 W WASHINGTON BLVD 506 N MONTICELLO AVE 637 N TRUMBULL AVE 411 N RIDGEWAY AVE 416 N LAWNDALE AVE 428 N TROY ST 549 N LAWNDALE AVE 3738 W HURON ST 726 N HAMILIN AVE 738 N ST LOUIS AVE 3501 W CHICAGO AVE 615 N KEDZIE AVE 619 N TROY ST 628 N RIDGEWAY AVE 525 N ALBANY AVE 2943 W FULTON ST 1220 N NORTH BRANCH ST 2054 W WARREN BLVD 2126 W MADISON ST 2054 W HAMILIN AVE 939 N DRAKE AVE 2842 W ADAMS ST | Owned by City - | RT-4 RT-4 RT-4 RT-4 RT-4 RT-4 RT-4 RT-4 | 27 NEAR WEST SIDE 27 HUMBOLDT PARK 27 HEAR WEST SIDE 27 NEAR WEST SIDE 27 NEAR WEST SIDE 27 NEAR WEST SIDE 27 HUMBOLDT PARK 27 EAST GARFIELD PARK 27 EAST GARFIELD PARK | Partially Verified Verified Unverified Unverified Unverified Unverified Verified Unverified Unverified Unverified Unverified Unverified Unverified Unverified Unverified Unverified Verified Unverified Verified Verified Unverified Verified Unverified Verified Unverified Unverified Verified | 9/1/1977 |
| 17-07-327-014-0000 16-11-124-043-0000 16-11-124-043-0000 16-11-131-022-0000 16-11-131-043-0000 16-11-131-043-0000 16-11-131-043-0000 16-11-104-029-0000 16-11-104-029-0000 16-11-201-009-0000 16-11-201-009-0000 16-11-201-009-0000 16-12-103-019-0000 16-12-103-019-0000 16-12-103-019-0000 16-12-103-019-0000 16-12-103-019-0000 17-05-201-010-0000 17-18-103-023-0000 17-07-327-020-0000 17-18-103-023-0000 17-08-101-09-0000 16-02-320-018-0000 16-02-320-018-0000 16-02-320-018-0000 16-03-11-11-03-00000 16-03-11-11-03-00000 16-03-11-11-03-00000 16-03-11-11-03-00000 16-03-11-11-03-00000 16-03-11-11-03-00000 16-03-11-11-03-00000 16-03-11-11-03-00000 16-03-11-11-03-00000 | 2011 W WASHINGTON BLVD 506 N MONTICELLO AVE 637 N TRUMBULL AVE 411 N RIDGEWAY AVE 416 N LAWNIDALE AVE 428 N TROY ST 549 N LAWNIDALE AVE 3738 W HURON ST 726 N HAMILIN AVE 738 N ST LOUIS AVE 3501 W CHICAGO AVE 600 N CENTRAL PARK AVE 615 N KEDZIE AVE 619 N TROY ST 628 N RIDGEWAY AVE 525 N ALBANY AVE 2943 W FULTON ST 1220 N NORTH BRANCH ST 2059 W MADISON ST 2054 W WARREN BLVD 2126 W MADISON ST 954 N HAMILIN AVE 939 N DRAKE AVE 8482 W ADAMS ST 2945 W JACKSON BLVD | Owned by City Y Owned by City Y Owned by City - | RT-4 RT-4 RT-4 RT-4 RT-4 RT-4 RT-4 RT-4 | 27 NEAR WEST SIDE 27 HUMBOLDT PARK 27 HOMBOLDT PARK 27 HOMBOLDT PARK 27 NEAR WEST SIDE 27 NEAR WEST SIDE 27 NEAR WEST SIDE 27 NEAR WEST SIDE 27 HUMBOLDT PARK 27 HAMBOLDT PARK 2 | Partially Verified Verified Unverified Unverified Unverified Unverified Verified Unverified Verified | 9/1/1977 |
| 17-07-327-014-0000 16-11-124-043-0000 16-11-124-043-0000 16-11-131-022-0000 16-11-131-043-0000 16-11-131-043-0000 16-11-131-043-0000 16-11-104-029-0000 16-11-104-029-0000 16-11-201-009-0000 16-11-201-009-0000 16-11-201-009-0000 16-12-103-019-0000 16-12-103-019-0000 16-12-103-019-0000 16-12-103-019-0000 16-12-103-019-0000 16-13-103-009-0000 17-07-327-020-0000 17-08-201-010-0000 17-08-101-00000 16-02-320-018-0000 16-02-320-018-0000 16-03-103-008-0000 16-13-103-008-0000 16-13-103-008-0000 16-13-103-008-0000 16-13-103-008-0000 16-13-103-008-0000 16-13-103-008-0000 16-13-103-008-0000 16-13-103-008-0000 | 2011 W WASHINGTON BLVD 506 N MONTICELLO AVE 637 N TRUMBULL AVE 411 N RIDGEWAY AVE 416 N LAWNIDALE AVE 428 N TROY ST 549 N LAWNIDALE AVE 3738 W HURON ST 726 N HAMILIN AVE 738 N ST LOUIS AVE 3501 W CHICAGO AVE 600 N CENTRAL PARK AVE 615 N KEDZIE AVE 619 N TROY ST 628 N RIDGEWAY AVE 525 N ALBANY AVE 2943 W FULTON ST 2059 W MADISON ST 2054 W WARREN BLVD 2126 W MADISON ST 2954 N HAMILIN AVE 939 N DRAKE AVE 8842 W ADAMS ST 2945 W MADISON ST 2929 W MADISON ST 2929 W MADISON ST 2927 W MADISON ST | Owned by City Y Owned by City Y Owned by City - | RT-4 RT-4 RT-4 RT-4 RT-4 RT-4 RT-4 RT-4 | 27 NEAR WEST SIDE 27 HUMBOLDT PARK 27 HOMROLDT PARK 27 HOMROLDT PARK 27 NEAR WEST SIDE 27 HUMBOLDT PARK 27 HUMBOLDT PARK 27 HUMBOLDT PARK 27 HAST GARFIELD PARK 27 EAST GA | Partially Verified Verified Unverified Verified Verified Verified Verified Verified Unverified | 9/1/1977 |
| 17-07-327-014-0000 16-11-124-043-0000 16-11-124-043-0000 16-11-131-022-0000 16-11-131-043-0000 16-11-131-043-0000 16-11-104-029-0000 16-11-104-029-0000 16-11-104-029-0000 16-11-201-024-0000 16-11-201-024-0000 16-11-201-024-0000 16-11-103-019-0000 16-11-103-019-0000 16-11-103-019-0000 16-11-103-019-0000 16-11-103-019-0000 17-18-103-0000 17-07-327-020-0000 17-18-103-023-0000 17-07-327-020-0000 16-13-110-049-0000 16-13-110-049-0000 16-13-111-03-0000 16-13-111-03-0000 16-13-111-03-00000 16-13-110-0000000 16-13-110-000000000000000000000000000000 | 2011 W WASHINGTON BLVD 506 M MONTICELLO AVE 637 N TRUMBULL AVE 411 N RIDGEWAY AVE 416 N LAWNDALE AVE 428 N TROY ST 549 N LAWNDALE AVE 3738 W HURON ST 726 N HAMLIN AVE 738 N ST LOUIS AVE 63501 W CHICAGO AVE 600 N CENTRAL PARK AVE 615 N KEDZIE AVE 619 N TROY ST 628 N RIDGEWAY AVE 525 N ALBANY AVE 525 N ALBANY AVE 526 N ALBANY AVE 527 N WADISON ST 10204 W WARREN BLVD 2126 W MADISON ST 939 N DRAKE AVE 2842 W ADAMS ST 2945 W JACKSON BLVD 2929 W MADISON ST 2927 W MADISON ST | Owned by City - | RT-4 RT-4 RT-4 RS-3 RT-4 RT-4 RS-3 RT-4 RT-4 RS-3 B3-1 RT-4 RS-3 RT-4 PMD 3 B1-3 RT-4 B1-3 RS-3 RS-3 RT-4 RT-4 RT-3 RS-3 RT-4 RT-4 RT-2 RT-4 RT-3 RS-3 RT-4 RT-4 RT-3 RS-3 RT-4 RT-4 RT-4 RT-4 RT-4 RT-4 RT-4 RT-4 | 27 NEAR WEST SIDE 27 HUMBOLDT PARK 27 HEAR WEST SIDE 27 NEAR WEST SIDE 27 NEAR WEST SIDE 27 HUMBOLDT PARK 27 HUMBOLDT PARK 27 HUMBOLDT PARK 27 EAST GARFIELD PARK | Partially Verified Verified Unverified Unverified Unverified Unverified Verified Unverified Verified Verified Verified Verified Verified Verified Verified Verified Verified Unverified Verified Unverified Verified Verified Unverified | 9/1/1977 |
| 17-07-327-014-0000 16-11-124-043-0000 16-11-124-043-0000 16-11-131-022-0000 16-11-131-022-0000 16-11-131-043-0000 16-11-131-043-0000 16-11-104-029-0000 16-11-104-029-0000 16-11-201-024-0000 16-11-201-024-0000 16-11-201-024-0000 16-11-201-024-0000 16-11-103-019-0000 16-11-103-019-0000 16-11-103-019-0000 16-11-103-019-0000 16-11-114-032-0000 16-11-114-032-0000 17-18-103-0000 17-18-103-0000 17-18-103-0000 16-13-103-0000 16-13-110-00000 16-13-110-00000 16-13-110-00000 16-13-110-00000 16-13-103-00000 16-13-103-000000 16-13-103-00000000 16-13-103-000000000000000000000000000000 | 2011 W WASHINGTON BLVD 506 N MONTICELLO AVE 637 N TRUMBULL AVE 411 N RIDGEWAY AVE 416 N LAWNDALE AVE 428 N TROY ST 549 N LAWNDALE AVE 3738 W HURON ST 726 N HAMILIN AVE 738 N ST LOUIS AVE 615 N KEDZIE AVE 619 N TROY ST 628 N RIDGEWAY AVE 525 N ALBANY AVE 2943 W FULTON ST 1220 N NORTH BRANCH ST 2054 W WARREN BLVD 2126 W MADISON ST 2954 W HAMILIN AVE 2842 W JACKSON BLVD 2929 W MADISON ST 2954 W JACKSON BLVD 2929 W MADISON ST 2925 W MADISON ST 2927 W MADISON ST 2925 W MADISON ST | Owned by City - | RT-4 RT-4 RT-4 RT-4 RT-4 RT-4 RS-3 RT-4 RT-4 RS-3 B3-1 RT-4 C1-1 RS-3 RT-4 RS-3 RT-4 RS-3 RT-4 RS-3 RT-4 RT-4 C1-2 C1-2 C1-2 RT-4 RT-4 RT-4 RT-4 RT-4 RT-4 RT-4 RT-4 | 27 NEAR WEST SIDE 27 HUMBOLDT PARK 27 EAST GARTIELD PARK 27 EAST GARTIELD PARK 27 HUMBOLDT PARK 27 EAST GARTIELD PARK 27 EAST | Partially Verified Verified Unverified Verified Unverified Verified Verified Verified Verified Unverified | 9/1/1977 |
| 17-07-327-014-0000 16-11-124-043-0000 16-11-124-043-0000 16-11-131-043-0000 16-11-131-043-0000 16-11-131-043-0000 16-11-131-043-0000 16-11-104-029-0000 16-11-104-029-0000 16-11-201-009-0000 16-11-201-009-0000 16-11-201-009-0000 16-12-103-019-0000 16-12-103-019-0000 16-12-103-019-0000 16-12-103-019-0000 16-12-103-019-0000 16-12-103-019-0000 16-12-104-0000 17-05-201-010-0000 17-05-201-010-0000 17-05-201-010-0000 17-05-201-010-0000 16-13-110-00000 16-02-320-018-0000 16-02-320-018-0000 16-13-110-00000 16-13-110-00000 16-13-110-000000 16-13-103-009-0000 16-13-103-009-0000 16-13-103-009-0000 16-13-103-009-0000 16-13-103-009-0000 16-13-103-000000 16-13-103-000-00000 16-13-103-000-00000 16-13-103-000000000000000000000000000000 | 2011 W WASHINGTON BLVD 506 N MONTICELLO AVE 637 N TRUMBULL AVE 411 N RIDGEWAY AVE 416 N LAWNIDALE AVE 428 N TROY ST 549 N LAWNIDALE AVE 3738 W HURON ST 726 N HAMILIN AVE 738 N ST LOUIS AVE 6301 N CHITARL PARK AVE 615 N KEDZIE AVE 619 N TROY ST 628 N RIDGEWAY AVE 525 N ALBANY AVE 2943 W FULTON ST 2059 W MADISON ST 2054 W WARREN BLVD 2126 W MADISON ST 939 N DRAKE AVE 842 W ADAMS ST 2945 W JACKSON BLVD 2929 W MADISON ST 2927 W MADISON ST | Owned by City - | RT-4 RT-4 RT-4 RT-4 RT-4 RT-4 RT-4 RT-4 | 27 NEAR WEST SIDE 27 HUMBOLDT PARK 27 EAST GARFIELD PARK 27 NEAR WEST SIDE 27 NEAR WEST SIDE 27 NEAR WEST SIDE 27 NEAR WEST SIDE 27 HUMBOLDT PARK 27 HUMBOLDT PARK 27 EAST GARFIELD PARK 27 NEAR WEST SIDE 27 REAR GARFIELD PARK 27 NEAR WEST SIDE | Partially Verified Verified Unverified Verified Verified Verified Verified Unverified | 9/1/1977 |
| 17-07-327-014-0000 16-11-124-043-0000 16-11-121-007-0000 16-11-131-022-0000 16-11-131-022-0000 16-11-131-029-0000 16-11-103-028-0000 16-11-103-028-0000 16-11-103-028-0000 16-11-101-009-0000 16-11-101-009-0000 16-11-117-041-0000 16-11-101-009-0000 16-11-117-041-0000 16-11-108-019-0000 16-11-118-019-0000 16-11-118-019-0000 16-11-118-019-0000 16-119-009-0000 17-18-103-009-0000 17-18-103-019-0000 16-11-1109-0000 16-11-1109-0000 16-11-1109-0000 16-11-1109-0000 16-11-1109-0000 16-11-1109-0000 16-11-1109-0000 16-11-1109-0000 16-11-1109-0000 16-11-1109-0000 16-11-1109-0000 16-11-1109-0000 16-11-1109-00000 16-11-1109-00000 16-11-1109-00000 16-11-1109-00000 16-11-1109-00000 16-11-1109-00000 16-11-1109-00000 16-11-1109-00000 16-11-1109-00000 16-11-1109-000000 16-11-1109-0000000 16-11-1109-00000000000000000000000000000 | 2011 W WASHINGTON BLVD 506 M MONTICELLO AVE 637 N TRUMBULL AVE 411 N RIDGEWAY AVE 416 N LAWNDALE AVE 428 N TROY ST 549 N LAWNDALE AVE 3738 W HURON ST 726 N HAMLIN AVE 738 N ST LOUIS AVE 610 N CENTRAL PARK AVE 615 N KEDZIE AVE 619 N TROY ST 628 N RIDGEWAY AVE 525 N ALBANY AVE 525 N ALBANY AVE 526 N ALBANY AVE 527 N WADISON ST 5284 W WARREN BLVD 5216 W MADISON ST 524 W WAREN BLVD 525 W ALBANS ST 524 W WADISON ST 525 W MADISON ST 526 W MADISON ST 527 W MADISON ST 52927 W MADISON ST 52927 W MADISON ST 52927 W MADISON ST 52928 W MADISON ST 52928 W MADISON ST 52929 W MADISON ST 52927 W MADISON ST 52925 W MADISON ST 52925 W MADISON ST 5293 W DARKE AVE 5253 W WAREN BLVD 527 SACRAMENTO BLVD 527 SACRAMENTO BLVD 5255 W MADISON ST | Owned by City - | RT-4 RT-4 RT-4 RT-4 RT-4 RT-4 RS-3 RT-4 RT-4 RS-3 B3-1 RT-4 RS-3 RT-4 RS-3 RT-4 RS-3 RT-4 RS-3 RT-4 RS-3 RT-4 RT-4 RS-3 RT-4 RT-4 RT-3 RS-3 RT-4 RT-4 RT-4 RT-4 RT-4 RT-4 RT-4 RT-4 | 27 NEAR WEST SIDE 27 HUMBOLDT PARK 27 HOMBOLDT PARK 27 NEAR WEST SIDE 27 NEAR WEST SIDE 27 NEAR WEST SIDE 27 HUMBOLDT PARK 27 EAST GARFIELD PARK 27 EAST G | Partially Verified Verified Unverified Unverified Unverified Unverified Unverified Verified Unverified Verified Verified Verified Verified Verified Verified Verified Unverified | 9/1/1977 |
| 17-07-327-014-0000 16-11-124-043-0000 16-11-124-043-0000 16-11-131-022-0000 16-11-131-022-0000 16-11-131-043-0000 16-11-131-043-0000 16-11-104-029-0000 16-11-104-029-0000 16-11-201-024-0000 16-11-201-024-0000 16-11-201-024-0000 16-11-104-019-0000 16-11-104-019-0000 16-11-103-019-0000 16-11-103-019-0000 16-11-114-032-0000 16-11-114-032-0000 17-18-103-0010-0000 17-18-103-0010-0000 17-18-103-0010-0000 17-18-103-0010-0000 16-13-110-00000 16-13-110-00000 16-13-110-00000 16-13-103-009-0000 16-13-103-009-0000 16-13-103-009-0000 16-13-110-00000 16-13-110-00000 16-13-110-000000 16-13-110-000000 16-13-110-000000 16-13-110-000000 16-13-110-000000 16-13-110-0000000 16-13-110-0000000 16-13-110-000000000000000000000000000000 | 2011 W WASHINGTON BLVD 506 N MONTICELLO AVE 637 N TRUMBULL AVE 411 N RIDGEWAY AVE 416 N LAWNDALE AVE 428 N TROY ST 549 N LAWNDALE AVE 3738 W HURON ST 726 N HAMILIN AVE 738 N ST LOUIS AVE 615 N KEDZIE AVE 619 N TROY ST 628 N RIDGEWAY AVE 525 N ALBANY AVE 2243 W FULTON ST 1220 N NORTH BRANCH ST 2054 W WARREN BLVD 2126 W MADISON ST 2054 W WARREN BLVD 2126 W MADISON ST 2945 W JACKSON BLVD 2929 W MADISON ST 2929 SW MADISON ST 2929 SW MADISON ST 2925 W MADISON ST 2555 W MADISON ST 2555 W MADISON ST 2555 W MADISON ST | Owned by City | RT-4 RT-4 RT-4 RT-4 RT-4 RT-4 RS-3 RT-4 RT-4 RS-3 B3-1 RT-4 RS-3 RT-4 RS-3 RT-4 RS-3 RT-4 RS-3 RT-4 RS-3 RT-4 RT-1 RS-3 RT-4 RT-1 RS-3 RT-1 RS-3 RT-1 RS-3 RT-1 RT-1 RS-3 RT-1 RT-1 RS-3 RT-1 RT-1 RS-3 RT-1 RT-1 RT-1 RT-1 RT-1 RT-1 RT-1 RT-1 | 27 NEAR WEST SIDE 27 HUMBOLDT PARK 27 HEAR WEST SIDE 27 NEAR WEST SIDE 27 NEAR WEST SIDE 27 HUMBOLDT PARK 27 EAST GARFIELD PARK 27 NEAR WEST SIDE | Partially Verified Verified Unverified Verified Verified Verified Verified Unverified | 9/1/1977 |
| 17-07-327-014-0000 16-11-124-043-0000 16-11-124-007-0000 16-11-131-022-0000 16-11-131-023-0000 16-11-131-043-0000 16-11-104-029-0000 16-11-104-029-0000 16-11-104-029-0000 16-11-104-029-0000 16-11-104-019-0000 16-11-104-019-0000 16-11-104-019-0000 16-11-102-012-0000 16-11-104-019-0000 16-11-104-019-0000 16-12-103-019-0000 16-12-103-019-0000 16-12-103-019-0000 17-18-103-023-0000 17-18-103-023-0000 17-18-103-023-0000 17-18-103-018-0000 16-13-111-023-0000 16-13-111-023-0000 16-13-111-023-0000 16-13-113-03-09-0000 16-13-103-019-0000 16-13-103-019-0000 16-13-103-019-0000 16-13-103-019-0000 16-13-103-019-0000 16-13-103-019-0000 16-13-103-019-0000 16-13-103-019-0000 16-13-103-019-0000 16-13-103-019-0000 16-13-103-019-0000 16-13-103-019-0000 16-13-103-019-0000 16-13-103-019-0000 16-13-103-019-0000 16-13-103-019-0000 16-13-103-020-0000 16-13-103-020-0000 16-13-202-009-0000 16-13-202-009-0000 | 2011 W WASHINGTON BLVD 506 M MONTICELLO AVE 637 N TRUMBULL AVE 411 N RIDGEWAY AVE 416 N LAWNDALE AVE 428 N TROY ST 549 N LAWNDALE AVE 738 N HAWNDALE AVE 738 N HAWNDALE AVE 738 N ST LOUIS AVE 600 N CENTRAL PARK AVE 615 N KEDZIE AVE 619 N TROY ST 628 N RIDGEWAY AVE 525 N ALBANY AVE 2933 W FULTON ST 1220 N NORTH BRANCH ST 2059 W MADISON ST 2054 W WARREN BLVD 2126 W MADISON ST 2937 W MADISON ST 2927 W MADISON ST 2938 W WARREN BLVD 127 S SACRAMENTO BLVD 1449 W MARREN BLVD 127 S SACRAMENTO BLVD 1449 W MONROE ST 2555 W MADISON ST 2533 W MADISON ST 2533 W MADISON ST | Owned by City - | RT-4 RT-4 RT-4 RT-4 RT-4 RS-3 RT-4 RT-4 RT-4 RS-3 RT-4 RT-4 C1-1 RS-3 RT-4 PMD 3 RT-4 PMD 3 RT-4 PMD 3 RT-4 RS-3 RT-4 RS-3 RT-4 RT-4 RS-3 RT-4 RT-4 RT-4 RT-4 RT-4 RT-4 RT-4 RT-4 | 27 NEAR WEST SIDE 27 HUMBOLDT PARK 27 HAST SIDE 27 NEAR WEST SIDE 27 NEAR WEST SIDE 27 NEAR WEST SIDE 27 HUMBOLDT PARK 27 EAST GARFIELD PARK 27 NEAR WEST SIDE 27 NEAR W | Partially Verified Verified Unverified | 9/1/1977 |
| 17-07-327-014-0000 16-11-124-043-0000 16-11-121-007-0000 16-11-131-022-0000 16-11-131-022-0000 16-11-131-023-0000 16-11-103-028-0000 16-11-103-028-0000 16-11-103-028-0000 16-11-201-009-0000 16-11-201-009-0000 16-11-102-012-0000 16-11-103-028-0000 16-11-103-028-0000 16-11-103-028-0000 16-11-103-00000 16-11-114-032-0000 16-11-108-012-0000 16-11-114-032-0000 16-11-114-032-0000 17-18-103-023-0000 17-18-103-023-0000 17-18-103-03-0000 16-13-111-03-0000 16-13-111-03-00000 16-13-111-03-00000 16-13-111-03-00000 16-13-111-03-000000 16-13-111-03-0000000 16-13-103-001-00000 16-13-103-001-00000 16-13-103-001-00000 16-13-103-001-00000 16-13-103-001-00000 16-13-103-001-00000 16-13-103-001-00000 16-13-103-001-00000 16-13-103-001-00000 16-13-103-001-00000 16-13-103-001-00000 16-13-103-001-00000 16-13-103-001-00000 16-13-103-001-00000 16-13-103-001-00000 16-13-103-001-00000 16-13-103-001-00000 16-13-202-00000000 16-13-202-00000000000000000000000000000000 | 2011 W WASHINGTON BLVD 506 M MONTICELLO AVE 637 N TRUMBULL AVE 411 N RIDGEWAY AVE 416 N LAWNDALE AVE 428 N TROY ST 549 N LAWNDALE AVE 738 W HURON ST 726 N HAMLIN AVE 738 N ST LOUIS AVE 600 N CENTRAL PARK AVE 615 N KEDZIE AVE 619 N TROY ST 628 N RIDGEWAY AVE 525 N ALBANY AVE 525 N ALBANY AVE 526 N ALBANY AVE 527 N WADISON ST 528 W MADISON ST 5294 W WADISON ST 5294 W MADISON ST 5294 W MADISON ST 5295 W MADISON ST 5292 W MADISON ST 5293 W MADISON ST 5292 W MADISON ST 5293 W WADISON ST 5293 W WADISON ST 5293 W WADISON ST 5292 W MADISON ST 5293 W WARER BLVD 127 S SACRAMENTO BLVD 127 S SACRAMENTO BLVD 1275 SACRAMENTO BLVD 1275 SACRAMENTO BLVD 1275 SACRAMENTO BLVD 1275 SACRAMENTO BLVD 12555 W MADISON ST 52533 W MADISON ST 52533 W MADISON ST 52533 W MADISON ST | Owned by City - | RT-4 RT-4 RT-4 RS-3 RT-4 RT-4 RS-3 RT-4 RT-4 RS-3 RT-4 C1-1 RS-3 RT-4 RT-4 RS-3 RT-4 RT-4 RT-4 RT-4 RT-4 RT-4 RT-4 RT-4 | 27 NEAR WEST SIDE 27 HUMBOLDT PARK 27 NEAR WEST SIDE 27 NEAR WEST SIDE 27 NEAR WEST SIDE 27 HUMBOLDT PARK 27 EAST GARFIELD PARK 27 NEAR WEST SIDE | Partially Verified Verified Unverified | 9/1/1977 |
| 17-07-327-014-0000 16-11-124-043-0000 16-11-124-043-0000 16-11-131-022-0000 16-11-131-022-0000 16-11-131-043-0000 16-11-134-043-0000 16-11-104-029-0000 16-11-104-029-0000 16-11-201-024-0000 16-11-201-024-0000 16-11-201-024-0000 16-11-201-024-0000 16-11-103-019-0000 16-11-103-019-0000 16-11-103-019-0000 16-11-103-019-0000 16-11-103-019-0000 17-18-103-0000 17-18-103-0000 17-18-103-0000 17-18-103-0000 16-13-103-0000 16-13-103-0000 16-13-103-00000 16-13-103-00000 16-13-103-00000 16-13-103-00000 16-13-103-000000 16-13-103-009-0000 16-13-103-009-0000 16-13-103-009-0000 16-13-103-009-0000 16-13-103-009-0000 16-13-103-009-0000 16-13-103-009-0000 16-13-103-009-0000 16-13-103-009-0000 16-13-103-009-0000 16-13-103-009-0000 16-13-103-009-0000 16-13-103-009-0000 16-13-103-009-0000 16-13-103-009-0000 16-13-103-009-0000 16-13-103-009-0000 16-13-103-009-0000 16-13-103-009-0000 16-13-103-009-0000 16-13-103-009-0000 16-13-103-009-0000 16-13-103-009-0000 16-13-103-009-0000 16-13-103-009-0000 16-13-103-009-0000 16-13-103-009-0000 16-13-103-009-0000 | 2011 W WASHINGTON BLVD 506 N MONTICELLO AVE 637 N TRUMBULL AVE 411 N RIDGEWAY AVE 416 N LAWNDALE AVE 428 N TROY ST 549 N LAWNDALE AVE 3738 W HURON ST 726 N HAMILIN AVE 738 N ST LOUIS AVE 3501 W CHICAGO AVE 615 N KEDZIE AVE 619 N TROY ST 628 N RIDGEWAY AVE 225 N ALBANY AVE 2243 W FULTON ST 1220 N NORTH BRANCH ST 2059 W MADISON ST 2054 W WARREN BLVD 2126 W MADISON ST 2945 W JACKSON BLVD 2929 W MADISON ST 2927 W MADISON ST 2927 W MADISON ST 2927 W MADISON ST 2928 W MADISON ST 2928 W MADISON ST 2928 W MADISON ST 2929 W MADISON ST 2929 W MADISON ST 2929 W MADISON ST 2925 W MADISON ST 2553 W MADISON ST 2855 W LAKE ST 2432 W MADISON ST 2832 W MADISON ST | Owned by City | RT-4 RT-4 RT-4 RT-4 RT-4 RT-4 RT-4 RT-4 | 27 NEAR WEST SIDE 27 HUMBOLDT PARK 27 EAST GARTIELD PARK 27 HUMBOLDT PARK 27 HUMBOLDT PARK 27 HUMBOLDT PARK 27 TEAST GARRIELD PARK 27 EAST GARRIELD PARK 27 NEAR WEST SIDE 27 EAST GARRIELD PARK 27 NEAR WEST SIDE 27 NEAR WEST SIDE 27 EAST GARRIELD PARK 27 NEAR WEST | Partially Verified Verified Unverified Verified Unverified | 9/1/1977 |
| 17-07-327-014-0000 16-11-124-043-0000 16-11-121-007-0000 16-11-131-022-0000 16-11-131-023-0000 16-11-131-043-0000 16-11-104-029-0000 16-11-104-029-0000 16-11-104-029-0000 16-11-104-029-0000 16-11-104-009-0000 16-11-101-009-0000 16-11-101-009-0000 16-11-102-012-00000 16-11-103-019-0000 16-11-104-019-00000 16-11-104-019-00000 16-11-105-011-00000000000000000000000000 | 2011 W WASHINGTON BLVD 506 M MONTICELLO AVE 637 N TRUMBULL AVE 411 N RIDGEWAY AVE 416 N LAWNDALE AVE 428 N TROY ST 549 N LAWNDALE AVE 3738 W HURON ST 726 N HAMLIN AVE 738 N ST LOUIS AVE 600 N CENTRAL PARK AVE 615 N KEDZIE AVE 619 N TROY ST 628 N RIDGEWAY AVE 525 N ALBANY AVE 525 N ALBANY AVE 526 N WADISON ST 1220 N NORTH BRANCH ST 12054 W WADREN BLVD 1216 W MADISON ST 954 N HAMLIN AVE 939 N DRAKE AVE 2842 W ADAMS ST 2927 W MADISON ST 2927 W MADISON ST 2927 W MADISON ST 2928 W MADISON ST 2927 W MADISON ST 2938 N DRAKE AVE 2842 W ADAMS ST 2927 W MADISON ST 2925 W MADISON ST 2925 W MADISON ST 2925 W MADISON ST 2555 W MADISON ST 2553 W WARREN BLVD 127 S SACRAMENTO BLVD 149 W MONROE ST 2555 W MADISON ST 2533 W MADISON ST 2533 W MADISON ST 2533 W MADISON ST 2555 W MADISON ST 2553 W MADISON ST 2555 W FANCISCO AVE 2649 W WILCOX ST | Owned by City | RT-4 RT-4 RT-4 RT-4 RT-4 RS-3 RT-4 RT-4 RS-3 RT-4 RT-4 RS-3 RT-4 RS-3 RT-4 PMD 3 RT-4 PMD 3 RT-4 RS-3 RT-4 PMD 3 RT-4 RT-4 RS-3 RT-4 RT-4 RT-4 RT-4 RT-4 RT-4 RT-4 RT-4 | 27 NEAR WEST SIDE 27 HUMBOLDT PARK 27 HAST SIDE 27 NEAR WEST SIDE 27 NEAR WEST SIDE 27 NEAR WEST SIDE 27 NEAR WEST SIDE 27 HUMBOLDT PARK 27 EAST GARFIELD PARK 28 FAST GARFIELD PARK 29 EAST GARFIELD PARK 20 EAST GARFIELD PARK 21 EAST GARFIELD PARK 22 EAST GARFIELD PARK 23 EAST GARFIELD PARK 24 EAST GARFIELD PARK 25 EAST GARFIELD PARK 26 NEAR WEST SIDE 27 NEAR WEST SIDE 28 NEAR WEST SIDE 27 NEAR WEST SIDE 27 NEAR WEST SIDE 28 NEAR WEST SIDE 27 NEAR WEST SIDE 28 NEAR WEST SIDE 29 NEAR WEST SIDE 27 NEAR WEST SIDE 27 NEAR WEST SIDE 28 NEAR WEST SIDE 28 NEAR WEST SIDE 28 NEAR WEST SIDE 29 NEAR WEST SIDE 27 NEAR WEST SIDE 28 NEAR WEST SIDE 29 NEAR WEST SIDE 27 NEAR WEST SIDE 27 NEAR WEST SIDE 28 NEAR WEST SIDE 29 NEAR WEST SIDE 27 NEAR W | Partially Verified Verified Unverified | 9/1/1977 |
| 17-07-327-014-0000 16-11-124-043-0000 16-11-124-043-0000 16-11-131-022-0000 16-11-131-022-0000 16-11-131-043-0000 16-11-134-043-0000 16-11-104-029-0000 16-11-104-029-0000 16-11-201-024-0000 16-11-201-024-0000 16-11-201-024-0000 16-11-201-024-0000 16-11-103-019-0000 16-11-103-019-0000 16-11-103-019-0000 16-11-103-019-0000 16-11-103-019-0000 17-18-103-0000 17-18-103-0000 17-18-103-0000 17-18-103-0000 16-13-103-0000 16-13-103-0000 16-13-103-00000 16-13-103-00000 16-13-103-00000 16-13-103-00000 16-13-103-000000 16-13-103-009-0000 16-13-103-009-0000 16-13-103-009-0000 16-13-103-009-0000 16-13-103-009-0000 16-13-103-009-0000 16-13-103-009-0000 16-13-103-009-0000 16-13-103-009-0000 16-13-103-009-0000 16-13-103-009-0000 16-13-103-009-0000 16-13-103-009-0000 16-13-103-009-0000 16-13-103-009-0000 16-13-103-009-0000 16-13-103-009-0000 16-13-103-009-0000 16-13-103-009-0000 16-13-103-009-0000 16-13-103-009-0000 16-13-103-009-0000 16-13-103-009-0000 16-13-103-009-0000 16-13-103-009-0000 16-13-103-009-0000 16-13-103-009-0000 16-13-103-009-0000 | 2011 W WASHINGTON BLVD 506 N MONTICELLO AVE 637 N TRUMBULL AVE 411 N RIDGEWAY AVE 416 N LAWNDALE AVE 428 N TROY ST 549 N LAWNDALE AVE 3738 W HURON ST 726 N HAMILIN AVE 738 N ST LOUIS AVE 3501 W CHICAGO AVE 615 N KEDZIE AVE 619 N TROY ST 628 N RIDGEWAY AVE 225 N ALBANY AVE 2243 W FULTON ST 1220 N NORTH BRANCH ST 2059 W MADISON ST 2054 W WARREN BLVD 2126 W MADISON ST 2945 W JACKSON BLVD 2929 W MADISON ST 2927 W MADISON ST 2927 W MADISON ST 2927 W MADISON ST 2928 W MADISON ST 2928 W MADISON ST 2928 W MADISON ST 2929 W MADISON ST 2929 W MADISON ST 2929 W MADISON ST 2925 W MADISON ST 2553 W MADISON ST 2855 W LAKE ST 2432 W MADISON ST 2832 W MADISON ST | Owned by City | RT-4 RT-4 RT-4 RT-4 RT-4 RT-4 RT-4 RT-4 | 27 NEAR WEST SIDE 27 HUMBOLDT PARK 27 EAST GARTIELD PARK 27 HUMBOLDT PARK 27 HUMBOLDT PARK 27 HUMBOLDT PARK 27 TEAST GARRIELD PARK 27 EAST GARRIELD PARK 27 NEAR WEST SIDE 27 EAST GARRIELD PARK 27 NEAR WEST SIDE 27 NEAR WEST SIDE 27 EAST GARRIELD PARK 27 NEAR WEST | Partially Verified Verified Unverified Verified Unverified | 9/1/1977 |
| 17-07-327-014-0000 16-11-124-043-0000 16-11-124-043-0000 16-11-131-022-0000 16-11-131-022-0000 16-11-131-043-0000 16-11-134-043-0000 16-11-104-029-0000 16-11-104-029-0000 16-11-104-029-0000 16-11-201-024-0000 16-11-201-024-0000 16-11-201-024-0000 16-11-104-019-0000 16-11-104-019-0000 16-11-104-019-0000 16-11-104-019-0000 16-11-104-019-0000 16-11-104-019-0000 16-11-104-019-0000 16-11-104-019-0000 17-18-103-009-0000 17-18-103-009-0000 16-13-103-009-0000 16-13-103-009-0000 16-13-103-009-0000 16-13-103-009-0000 16-13-103-009-0000 16-13-103-009-0000 16-13-103-009-0000 16-13-103-009-0000 16-13-103-009-0000 16-13-103-009-0000 16-13-103-009-0000 16-13-103-009-0000 16-13-103-009-0000 16-13-103-009-0000 16-13-103-009-0000 16-13-103-009-0000 16-13-103-009-0000 16-13-103-009-0000 16-13-103-009-0000 16-13-103-009-0000 16-13-103-009-0000 16-13-108-013-0000 16-13-108-013-0000 | 2011 W WASHINGTON BLVD 506 N MONTICELLO AVE 637 N TRUMBULL AVE 411 N RIDGEWAY AVE 416 N LAWNDALE AVE 428 N TROY ST 549 N LAWNDALE AVE 738 N HAWNDALE AVE 738 N HAWNDALE AVE 738 N ST LOUIS AVE 615 N KEDZIE AVE 615 N KEDZIE AVE 619 N TROY ST 628 N RIDGEWAY AVE 525 N ALBANY AVE 525 N ALBANY AVE 526 N ALBANY AVE 527 N WADISON ST 1020 N WADISON ST 1020 W MADISON ST 1021 W MADISON ST 1024 W WAREN BLVD 1021 W MADISON ST 1024 W WAREN BLVD 1029 W MADISON ST 1025 W MADISON ST 1026 W LAKE ST 1026 W LAKE ST | Owned by City | RT-4 RT-4 RT-4 RT-4 RT-4 RT-4 RS-3 RT-4 RT-4 RS-3 RT-4 C1-1 RS-3 RT-4 RS-3 RT-4 RS-3 RT-4 RS-3 RT-4 RT-2 C1-2 C1-2 C1-2 C1-2 C1-2 C1-2 C1-2 C1 | 27 NEAR WEST SIDE 27 HUMBOLDT PARK 27 HOMBOLDT PARK 27 EAST GARTIELD PARK 27 HUMBOLDT PARK 27 EAST GARRIELD PAR | Partially Verified Verified Unverified | 9/1/1977 |
| 17-07-327-014-0000 16-11-124-043-0000 16-11-124-043-0000 16-11-131-022-0000 16-11-131-022-0000 16-11-131-023-0000 16-11-104-029-0000 16-11-104-029-0000 16-11-104-029-0000 16-11-201-009-0000 16-11-201-009-0000 16-11-104-010000 16-11-102-012-00000 16-11-110-000000 16-11-114-032-00000 16-11-114-032-00000 16-11-114-032-00000 16-11-114-032-00000 17-18-103-003-000000 17-18-103-003-0000000000000000000000000000 | 2011 W WASHINGTON BLVD 506 N MONTICELLO AVE 637 N TRUMBULL AVE 411 N RIDGEWAY AVE 416 N LAWNDALE AVE 428 N TROY ST 549 N LAWNDALE AVE 3738 W HURON ST 726 N HAMILIN AVE 738 N ST LOUIS AVE 3501 W CHICAGO AVE 619 N TOUIS AVE 619 N TROY ST 628 N RIDGEWAY AVE 525 N ALBANY AVE 2293 W FULTON ST 1220 N NORTH BRANCH ST 2059 W MADISON ST 2054 W WARREN BLVD 2126 W MADISON ST 2945 W JACKSON BLVD 2929 W MADISON ST 2945 W JACKSON BLVD 2929 W MADISON ST 2925 W MADISON ST 2933 W MADISON ST 2855 W LAKE ST 2432 W MADISON ST 2855 W LAKE ST 2432 W MADISON ST 330 S FRANCISCO AVE 2649 W WILCOX ST 3130 S FRANCISCO AVE 2649 W WILCOX ST 3126 W LAKE ST 2937 W FIFTH AVE | Owned by City | RT-4 RT-4 RT-4 RT-4 RT-4 RT-4 RT-4 RT-4 | 27 NEAR WEST SIDE 27 HUMBOLDT PARK 27 HOMBOLDT PARK 27 NEAR WEST SIDE 27 NEAR WEST SIDE 27 NEAR WEST SIDE 27 HUMBOLDT PARK 27 EAST GARFIELD PARK 27 NEAR WEST SIDE 27 EAST GARFIELD PARK 27 NEAR WEST SIDE 27 NEAR WEST SIDE 27 NEAR WEST SIDE 27 EAST GARFIELD PARK 27 EAST GARFIELD PARK 27 EAST GARFIELD PARK 27 NEAR WEST SIDE 27 EAST GARFIELD PARK 27 EAS | Partially Verified Verified Unverified | 9/1/1977 |
| 17-07-327-014-0000 16-11-124-043-0000 16-11-124-007-0000 16-11-131-022-0000 16-11-131-023-0000 16-11-131-023-0000 16-11-104-029-0000 16-11-104-029-0000 16-11-104-029-0000 16-11-104-029-0000 16-11-101-024-0000 16-11-101-009-0000 16-11-101-009-0000 16-11-101-009-0000 16-11-101-009-0000 16-11-101-009-0000 16-11-101-009-0000 16-11-101-009-0000 16-11-101-009-0000 17-18-101-009-0000 17-18-101-009-0000 17-18-101-009-0000 17-18-101-009-0000 18-13-111-003-00000 16-13-111-003-00000 16-13-111-003-00000 16-13-103-009-00000 16-13-103-009-00000 16-13-103-009-00000 16-13-103-009-00000 16-13-103-009-00000 16-13-103-009-00000 16-13-103-009-00000 16-13-103-009-00000 16-13-103-009-00000 16-13-103-009-00000 16-13-103-009-00000 16-13-103-009-00000 16-13-202-009-00000 16-13-202-009-00000 16-13-202-009-00000 16-13-312-016-00000 16-13-312-016-00000 16-13-312-016-00000 16-13-3103-000000 16-13-3103-000000 16-13-3103-0000000 16-13-3103-00000000000000000000000000000 | 2011 W WASHINGTON BLVD 506 M MONTICELLO AVE 637 N TRUMBULL AVE 411 N RIDGEWAY AVE 416 N LAWNDALE AVE 428 N TROY ST 549 N LAWNDALE AVE 3738 W HURON ST 726 N HAMLIN AVE 738 N ST LOUIS AVE 610 N CENTRAL PARK AVE 615 N KEDZIE AVE 619 N TROY ST 628 N RIDGEWAY AVE 525 N ALBANY AVE 525 N ALBANY AVE 525 N ALBANY AVE 526 W MADISON ST 1220 N NORTH BRANCH ST 12054 W WARREN BLVD 1216 W MADISON ST 954 N HAMLIN AVE 939 N DRAKE AVE 2842 W ADAMS ST 2927 W MADISON ST 2927 W MADISON ST 2927 W MADISON ST 2925 W MADISON ST 2925 W MADISON ST 2925 W MADISON ST 2543 W WARREN BLVD 127 S SACRAMENTO BLVD 1494 W MONROE ST 2553 W MADISON ST 2533 S FRANCISCO AVE 2649 W WILCOX ST 3126 W LAKE ST 2937 W FIFTH AVE 3112 W WALNUT ST | Owned by City - | RT-4 RT-4 RT-4 RS-3 RT-4 RS-3 RT-4 RT-4 RS-3 RT-4 C1-1 RS-3 RT-4 PMD 3 B1-3 RT-4 PMD 3 RT-4 PMD 3 RT-4 PMD 3 RT-4 PMD 3 RT-4 RT-4 PMD 3 RT-4 RT-4 PMD 3 RT-4 RT-4 RT-4 RT-4 RT-4 RT-4 RT-4 RT-4 | 27 NEAR WEST SIDE 27 HUMBOLDT PARK 27 NEAR WEST SIDE 27 NEAR WEST SIDE 27 NEAR WEST SIDE 27 NEAR WEST SIDE 27 HUMBOLDT PARK 27 EAST GARFIELD PARK 27 NEAR WEST SIDE 28 TEAST GARFIELD PARK 29 LEAST GARFIELD PARK 27 EAST GARFIELD PARK 28 EAST GARFIELD PARK 29 E | Partially Verified Verified Unverified | 9/1/1977 |
| 17-07-327-014-0000 16-11-124-043-0000 16-11-124-043-0000 16-11-131-022-0000 16-11-131-022-0000 16-11-131-023-0000 16-11-104-029-0000 16-11-104-029-0000 16-11-104-029-0000 16-11-104-029-0000 16-11-104-019-0000 16-11-101-001-0000 16-11-101-001-0000 16-11-101-001-0000 16-11-103-019-0000 16-11-103-019-0000 16-11-103-019-0000 16-11-114-032-0000 16-11-114-032-0000 17-18-103-023-0000 17-18-103-023-0000 17-18-103-019-0000 16-13-111-03-010000 16-13-111-03-00000 16-13-111-03-00000 16-13-111-03-00000 16-13-111-03-00000 16-13-111-03-000000 16-13-111-03-0000000 16-13-111-03-000000000000000000000000000 | 2011 W WASHINGTON BLVD 506 N MONTICELLO AVE 637 N TRUMBULL AVE 411 N RIDGEWAY AVE 416 N LAWNDALE AVE 428 N TROY ST 549 N LAWNDALE AVE 738 N HURON ST 726 N HAMLIN AVE 738 N ST LOUIS AVE 615 N KEDZIE AVE 615 N KEDZIE AVE 619 N TROY ST 628 N RIDGEWAY AVE 525 N ALBANY AVE 2243 W FULTON ST 1220 N NORTH BRANCH ST 1209 W MADISON ST 12054 W WARREN BLVD 2126 W MADISON ST 954 N HAMLIN AVE 2842 W ADAMS ST 2952 W MADISON ST 2929 W MADISON ST 2925 W MADISON ST 2933 W MAREN BLVD 127 S SACRAMENTO BLVD 127 S SACRAMENTO BLVD 127 S SACRAMENTO BLVD 127 S SACRAMENTO BLVD 1285 W LAKE ST 1233 W MADISON ST 1233 S FRANCISCO AVE 2649 W WILCOX ST 1310 K LAKE ST 12937 W FIFTH AVE 112 W WALLUT ST 126 N CHRISTIANA AVE | Owned by City | RT-4 RT-4 RT-4 RT-4 RS-3 RT-4 RT-4 RS-3 RT-4 RT-4 RS-3 RT-4 RT-4 RS-3 RT-4 RS-3 RT-4 RS-3 RT-4 RT-2 C1-2 C1-2 C1-2 C1-2 C1-2 C1-2 C1-2 M1-2 C1-2 M1-3 RT-4 RT-4 RT-4 RT-4 RT-4 RT-4 RT-4 RT-4 | 27 NEAR WEST SIDE 27 HUMBOLDT PARK 27 HOMBOLDT PARK 27 NEAR WEST SIDE 27 NEAR WEST SIDE 27 NEAR WEST SIDE 27 HUMBOLDT PARK 27 EAST GARFIELD PARK 27 EAST GARFIE | Partially Verified Verified Unverified | 9/1/1977 |
| 17-07-327-014-0000 16-11-124-043-0000 16-11-124-043-0000 16-11-131-022-0000 16-11-131-022-0000 16-11-131-043-0000 16-11-104-029-0000 16-11-104-029-0000 16-11-104-029-0000 16-11-201-024-0000 16-11-201-024-0000 16-11-201-024-0000 16-11-201-024-0000 16-11-104-019-0000 16-11-104-019-0000 16-11-104-019-0000 16-11-104-019-0000 16-11-104-019-0000 16-11-104-019-0000 16-11-104-019-0000 16-11-104-019-0000 17-18-103-009-0000 17-18-103-009-0000 16-13-103-009-0000 16-13-103-009-0000 16-13-103-009-0000 16-13-103-009-0000 16-13-103-009-0000 16-13-103-009-0000 16-13-103-009-0000 16-13-103-009-0000 16-13-103-009-0000 16-13-103-009-0000 16-13-103-009-0000 16-13-103-009-0000 16-13-103-009-0000 16-13-103-009-0000 16-13-103-009-0000 16-13-103-109-0000 16-13-103-109-0000 16-13-103-109-0000 16-13-103-109-0000 16-13-103-109-0000 16-13-103-109-0000 16-13-108-109-0000 16-13-108-013-0000 16-13-108-013-0000 16-13-108-013-0000 16-13-108-013-0000 16-13-108-013-0000 16-13-108-013-0000 16-11-227-007-0000 | 2011 W WASHINGTON BLVD 506 N MONTICELLO AVE 637 N TRUMBULL AVE 411 N RIDGEWAY AVE 416 N LAWNDALE AVE 428 N TROY ST 549 N LAWNDALE AVE 3738 W HURON ST 726 N HAMLIN AVE 738 N ST LOUIS AVE 615 N KEDZIE AVE 615 N KEDZIE AVE 619 N TROY ST 628 N RIDGEWAY AVE 525 N ALBANY AVE 525 N ALBANY AVE 526 N ALBANY AVE 527 N W FULTON ST 1220 N NORTH BRANCH ST 1020 N W MADISON ST 1024 W WARREN BLVD 2126 W MADISON ST 924 W MADISON ST 925 W JACKSON BLVD 229 W MADISON ST 2925 W MADISON ST 2933 W MAREN BLVD 127 S SACRAMENTO BLVD 127 S SACRAMENTO BLVD 127 S SACRAMENTO BLVD 1285 W LAKE ST 2333 W MADISON ST 2330 S FRANCISCO AVE 2649 W WILCOX ST 31126 W LAKE ST 2937 W FIFTH AVE 31126 W LAKE ST 2939 W FRANKLIN BLVD 2056 W WARDISON ST | Owned by City | RT-4 RT-4 RT-4 RT-4 RT-4 RT-4 RS-3 RT-4 RT-4 RS-3 RT-4 RT-4 RS-3 RT-4 RS-3 RT-4 RS-3 RT-4 RS-3 RT-4 RT-2 C1-2 C1-2 C1-2 C1-2 C1-2 C1-2 M1-2 C1-2 M1-3 RT-4 RT-4 RT-4 RT-4 RT-4 RT-4 RT-4 RT-4 | 27 NEAR WEST SIDE 27 HUMBOLDT PARK 27 HOMBOLDT PARK 27 EAST GARTIELD PARK 27 HUMBOLDT PARK 27 EAST GARRIELD PARK 27 HUMBOLDT PARK 27 | Partially Verified Verified Unverified | 9/1/1977 |
| 17-07-327-014-0000 16-11-124-043-0000 16-11-124-043-0000 16-11-131-022-0000 16-11-131-022-0000 16-11-131-043-0000 16-11-104-029-0000 16-11-104-029-0000 16-11-104-029-0000 16-11-201-024-0000 16-11-201-024-0000 16-11-201-024-0000 16-11-201-024-0000 16-11-104-012-0000 16-11-104-012-0000 16-11-104-012-0000 16-11-104-012-0000 16-11-104-012-0000 16-11-104-012-0000 16-11-104-012-0000 16-11-104-012-0000 16-11-104-012-0000 16-11-104-012-0000 16-11-104-012-0000 16-11-104-012-0000 16-11-104-012-0000 16-11-104-012-0000 16-11-104-012-0000 16-11-104-012-0000 16-11-104-012-0000 16-11-104-012-0000 16-11-104-012-0000 16-11-104-012-0000 16-11-104-012-0000 16-11-104-012-0000 16-11-104-012-0000 16-11-104-012-0000 16-11-104-012-0000 16-11-104-010-0000 16-11-104-010-0000 16-11-104-010-0000 16-11-104-010-0000 16-11-104-010-0000 16-11-104-010-0000 16-11-104-010-0000 16-11-104-010-0000 16-11-104-010-0000 16-11-104-010-0000 16-11-104-010-0000 16-11-104-010-0000 16-11-104-010-0000 16-11-104-010-0000 16-11-104-010-0000 16-11-104-010-0000 16-11-104-010-0000 16-11-104-010-0000 16-11-104-010-0000 16-11-104-010-0000 16-11-104-010-0000 16-11-104-010-0000 16-11-104-010-0000 | 2011 W WASHINGTON BLVD 506 N MONTICELLO AVE 637 N TRUMBULL AVE 411 N RIDGEWAY AVE 416 N LAWNIDALE AVE 428 N TROY ST 549 N LAWNIDALE AVE 3738 W HURON ST 726 N HAMILIN AVE 3738 W HURON ST 726 N HAMILIN AVE 3738 W HURON ST 726 N HAMILIN AVE 738 N ST LOUIS AVE 619 N TOUIS AVE 619 N TROY ST 628 N RIDGEWAY AVE 629 N KEDZIE AVE 619 N TROY ST 1220 N NORTH BRANCH ST 1220 N NORTH BRANCH ST 1220 N WADISON ST 1220 N WADISON ST 1245 W WARREN BLVD 1216 W MADISON ST 1295 W JACKSON BLVD 1292 W MADISON ST 1295 W JACKSON BLVD 1292 W MADISON ST 12925 W MADISON ST 1293 N WARREN BLVD 127 S SACRAMENTO BLVD 1449 W MONROE ST 12553 W MADISON ST 12555 W MADISON ST 12555 W MADISON ST 12553 W MADISON ST 12533 W MADISON ST 12533 W MADISON ST 12553 W MADISON ST 12553 W MADISON ST 1263 N CHRISTIAN AVE 1312 W WALNUT ST 126 N CHRISTIANA AVE 1312 W WARREN BLVD 1312 W WARREN BLVD 1312 W WARREN BLVD 1315 W WARREN BLVD 1316 W WARREN BLVD 1317 W WALNUT ST 1318 WARREN BLVD 1319 W WARREN BLVD 1311 W WALNUT ST | Owned by City - | RT-4 RT-4 RT-4 RT-4 RT-4 RT-4 RT-4 RT-3 RT-4 RT-4 RT-3 RT-4 RT-4 RS-3 RT-4 RS-3 RT-4 RS-3 RT-4 RS-3 RT-4 RT-2 C1-2 C1-2 RT-4 PD 103 C1-2 RT-4 PD 103 C1-2 RT-4 RT-4 RT-4 RT-4 RT-4 RT-4 RT-4 RT-4 | 27 NEAR WEST SIDE 27 HUMBOLDT PARK 27 EAST GARFIELD PARK 27 EAST GARFIELD PARK 27 EAST GARFIELD PARK 28 FAST GARFIELD PARK 27 EAST GARFIELD PARK 27 EAST GARFIELD PARK 28 FAST GARFIELD PARK 29 EAST GARFIELD PARK 20 FAST GARFIELD PARK 21 EAST GARFIELD PARK 27 EAST GARFIELD PARK 27 EAST GARFIELD PARK 28 FAST GARFIELD PARK 29 FAST GARFIELD PARK 21 EAST GARFIELD PARK 27 HUMBOLDT PAR | Partially Verified Verified Unverified | 9/1/1977 |
| 17-07-327-014-0000 16-11-124-043-0000 16-11-121-007-0000 16-11-131-022-0000 16-11-131-022-0000 16-11-131-023-0000 16-11-104-029-0000 16-11-104-029-0000 16-11-104-029-0000 16-11-104-029-0000 16-11-104-009-0000 16-11-104-009-0000 16-11-104-009-0000 16-11-102-012-00000 16-11-108-019-00000 16-11-108-019-00000 16-11-108-019-00000 16-11-108-019-00000 17-18-103-023-00000 17-18-103-023-00000 17-18-103-023-00000 17-18-103-003-00000 16-13-110-000000 16-13-110-000000000000000000000000000000 | 2011 W WASHINGTON BLVD 506 M MONTICELLO AVE 637 N TRUMBULL AVE 411 N RIDGEWAY AVE 416 N LAWNDALE AVE 428 N TROY ST 549 N LAWNDALE AVE 3738 W HURON ST 726 N HAMLIN AVE 3738 W HURON ST 726 N HAMLIN AVE 738 N ST LOUIS AVE 615 N KEDZIE AVE 615 N KEDZIE AVE 619 N TROY ST 628 N RIDGEWAY AVE 525 N ALBANY AVE 525 N ALBANY AVE 525 N ALBANY AVE 526 N WADISON ST 1220 N NORTH BRANCH ST 1220 N WARREN BLVD 1216 W MADISON ST 939 N DRAKE AVE 2842 W ADAMS ST 2945 W JACKSON BLVD 2929 W MADISON ST 2927 W MADISON ST 2927 W MADISON ST 2927 W MADISON ST 2928 W MADISON ST 2928 W MADISON ST 2928 W MADISON ST 2929 W MADISON ST 2929 W MADISON ST 2929 W MADISON ST 2921 W MADISON ST 2925 W MADISON ST 2933 W MADISON ST 2543 W WARREN BLVD 127 S SACRAMENTO BLVD 149 W MONROE ST 2553 W MADISON ST 2533 W MADISON ST 2533 W MADISON ST 2533 W MADISON ST 2533 W MADISON ST 2539 W MAREN BLVD 127 S ACRAMENTO BLVD 149 W MONROE ST 2555 W MADISON ST 2531 W MADISON ST 2532 W MADISON ST 2533 W MADISON ST 2534 W WARREN BLVD 127 S ACRAMENTO BLVD 149 W WORKEN BLVD 150 W WARREN BLVD 150 W | Owned by City - | RT-4 RT-4 RT-4 RT-4 RS-3 RT-4 RT-2 RT-4 RT-3 RT-4 RT-3 RT-4 RT-3 RT-4 RT-4 RT-4 RT-4 RT-4 RT-4 RT-4 RT-4 | 27 NEAR WEST SIDE 27 HUMBOLDT PARK 27 NEAR WEST SIDE 27 NEAR WEST SIDE 27 NEAR WEST SIDE 27 NEAR WEST SIDE 28 TAST GARFIELD PARK 27 EAST GARFIELD PARK 27 EAST GARFIELD PARK 28 TEAST GARFIELD PARK 29 EAST GARFIELD PARK 20 TEAST GARFIELD PARK 21 EAST GARFIELD PARK 27 NEAR WEST SIDE 27 NEAR WEST SIDE 27 NEAR WEST SIDE 27 EAST GARFIELD PARK 27 HUMBOLDT PARK 27 HUMBOL | Partially Verified Verified Unverified | 9/1/1977 |
| 17-07-327-014-0000 16-11-124-043-0000 16-11-124-043-0000 16-11-131-022-0000 16-11-131-022-0000 16-11-131-023-0000 16-11-104-029-0000 16-11-104-029-0000 16-11-104-029-0000 16-11-201-009-0000 16-11-201-009-0000 16-11-103-019-0000 16-11-103-019-0000 16-11-103-019-0000 16-11-103-019-0000 16-11-103-019-0000 16-11-103-019-0000 16-11-103-019-0000 16-11-103-019-0000 16-11-103-019-0000 16-11-103-019-0000 17-18-103-0000 17-18-103-0000 16-13-103-0000 16-13-103-0000 16-13-103-00000 16-13-103-00000 16-13-103-00000 16-13-103-00000 16-13-103-000000 16-13-103-000000 16-13-103-00000000 16-13-103-000000000000000000000000000000 | 2011 W WASHINGTON BLVD 506 N MONTICELLO AVE 637 N TRUMBULL AVE 411 N RIDGEWAY AVE 416 N LAWNDALE AVE 428 N TROY ST 549 N LAWNDALE AVE 3738 W HURON ST 726 N HAMILIN AVE 3381 NST LOUIS AVE 615 N KEDZIE AVE 615 N KEDZIE AVE 619 N TROY ST 628 N RIDGEWAY AVE 525 N ALBANY AVE 525 N ALBANY AVE 526 N WADISON ST 1020 N WADISON ST 1021 W WARREN BLVD 1216 W MADISON ST 1024 W WARREN BLVD 1216 W MADISON ST 1025 W JACKSON BLVD 1029 W MADISON ST 1029 W MADISON ST 1025 W MADISON ST 1025 W JACKSON BLVD 1029 W MADISON ST 1025 W JACKSON BLVD 1029 W MADISON ST 1025 W MADISON ST 1033 W MAREN BLVD 1149 W MONROE ST 1055 W MADISON ST 1056 W LAKE ST 1057 W HARMILIN AVE 1056 W WARREN BLVD 1057 W HAMILIN AVE | Owned by City | RT-4 RT-4 RT-4 RT-4 RT-4 RT-4 RS-3 RT-4 RT-4 RS-3 RT-4 RT-4 RS-3 RT-4 RS-3 RT-4 RS-3 RT-4 RS-3 RT-4 RT-4 RS-3 RT-4 RT-2 C1-2 C1-2 C1-2 C1-2 C1-2 M1-2 C1-2 M1-2 C1-2 M1-2 RT-4 RT-4 RT-4 RT-4 RT-4 RT-4 RT-1 RT-4 RT-1 RT-1 RS-3 RT-4 RT-4 RT-4 RT-1 RT-1 RT-1 RT-1 RT-1 RT-1 RT-1 RT-1 | 27 NEAR WEST SIDE 27 HUMBOLDT PARK 27 HOMBOLDT PARK 27 PARA WEST SIDE 27 NEAR WEST SIDE 27 NEAR WEST SIDE 27 NEAR WEST SIDE 27 HUMBOLDT PARK 27 EAST GARFIELD PARK 27 NEAR WEST SIDE 27 EAST GARFIELD PARK 27 NEAR WEST SIDE 27 EAST GARFIELD PARK 27 HUMBOLDT PARK 27 | Partially Verified Verified Unverified | 9/1/1977 |
| 17-07-327-014-0000 16-11-124-043-0000 16-11-124-007-0000 16-11-131-042-0000 16-11-131-043-0000 16-11-131-043-0000 16-11-104-029-0000 16-11-104-029-0000 16-11-104-029-0000 16-11-104-029-0000 16-11-104-009-0000 16-11-104-009-0000 16-11-104-009-0000 16-11-104-009-0000 16-11-104-009-0000 16-11-104-009-0000 16-11-104-009-0000 16-11-104-009-0000 17-18-103-009-0000 17-18-103-009-0000 17-18-103-009-0000 17-18-103-009-0000 18-13-111-003-00000 16-13-111-003-00000 16-13-111-003-00000 16-13-111-003-00000 16-13-111-003-00000 16-13-103-009-00000 16-13-103-009-00000 16-13-103-009-00000 16-13-103-009-00000 16-13-103-009-00000 16-13-103-009-00000 16-13-103-009-00000 16-13-103-009-00000 16-13-103-009-00000 16-13-103-009-00000 16-13-103-009-00000 16-13-103-009-00000 16-11-103-009-00000 16-11-103-009-00000 16-11-103-009-00000 16-11-103-009-00000 16-11-11-103-000000000000000000000000000 | 2011 W WASHINGTON BLVD 506 M MONTICELLO AVE 637 N TRUMBULL AVE 411 N RIDGEWAY AVE 416 N LAWNDALE AVE 428 N TROY ST 549 N LAWNDALE AVE 738 N HAWNDALE AVE 738 N HAWNDALE AVE 738 N ST LOUIS AVE 600 N CENTRAL PARK AVE 615 N KEDZIE AVE 619 N TROY ST 628 N RIDGEWAY AVE 525 N ALBANY AVE 525 N ALBANY AVE 526 N ALBANY AVE 526 N WADISON ST 1220 N NORTH BRANCH ST 2059 W MADISON ST 2054 W WARREN BLVD 2126 W MADISON ST 2937 W HADISON ST 2937 W MADISON ST 2927 W MADISON ST 2927 W MADISON ST 2927 W MADISON ST 2927 W MADISON ST 2938 W WARREN BLVD 127 S SACRAMENTO BLVD 1449 W MONROE ST 2555 W MADISON ST 2533 W WARREN BLVD 127 S SACRAMENTO BLVD 1449 W MONROE ST 2555 W MADISON ST 2533 W MADISON ST 2544 W WILLOX ST 3126 W LAKE ST 2432 W WARREN BLVD 2056 W MADISON ST 2137 N LAKE ST 2137 N LAKE ST 2137 N LAKE ST 2137 N HAMLIN AVE 2646 N RIDGEWAY AVE | Owned by City - | RT-4 RT-4 RT-4 RT-4 RT-4 RS-3 RT-4 RT-4 RS-3 RT-4 RT-4 RS-3 RT-4 RT-4 RS-3 RT-4 RT-4 RT-4 RT-1 RT-4 RT-1 RT-1 RT-1 RT-1 RT-1 RT-1 RT-1 RT-1 | 27 NEAR WEST SIDE 27 HUMBOLDT PARK 27 HAST SIDE 27 NEAR WEST SIDE 27 NEAR WEST SIDE 27 NEAR WEST SIDE 27 NEAR WEST SIDE 27 HUMBOLDT PARK 27 EAST GARFIELD PARK 27 EAST GARFIELD PARK 27 EAST GARFIELD PARK 28 FAST GARFIELD PARK 29 EAST GARFIELD PARK 20 EAST GARFIELD PARK 21 EAST GARFIELD PARK 27 EAST GARFIELD PARK 27 EAST GARFIELD PARK 28 FAST GARFIELD PARK 29 EAST GARFIELD PARK 21 EAST GARFIELD PARK 27 NEAR WEST SIDE 27 NEAR WEST SIDE 28 NEAR WEST SIDE 29 NEAR WEST SIDE 27 NEAR WEST SIDE 27 EAST GARFIELD PARK 27 HUMBOLDT PARK 27 H | Partially Verified Verified Unverified | 9/1/1977 |
| 17-07-327-014-0000 16-11-124-043-0000 16-11-121-007-0000 16-11-131-022-0000 16-11-131-022-0000 16-11-131-03-0000 16-11-104-029-0000 16-11-104-029-0000 16-11-104-029-0000 16-11-101-028-0000 16-11-101-009-0000 16-11-101-009-0000 16-11-117-041-0000 16-12-102-012-0000 16-12-102-012-0000 16-12-108-012-0000 16-12-108-012-0000 16-12-108-012-0000 16-12-108-012-0000 16-12-108-012-0000 16-12-108-012-0000 16-13-108-012-0000 17-18-103-023-0000 17-18-103-023-0000 17-18-103-013-0000 16-13-111-023-0000 16-13-111-023-0000 16-13-111-03-010-0000 16-13-110-0000 16-13-110-0000 16-13-108-010-0000 16-13-108-010-0000 16-13-108-010-0000 16-13-108-010-0000 16-13-108-010-0000 16-13-108-010-0000 16-13-108-010-0000 16-13-108-010-0000 16-13-108-010-0000 16-13-108-010-0000 16-13-108-010-0000 16-11-112-010-0000 16-11-112-010-0000 16-11-112-010-0000 16-11-111-010-00000 16-11-111-010-00000 16-11-111-010-00000 16-11-111-010-00000 16-11-111-010-00000 16-11-111-010-00000 16-11-111-010-00000 16-11-111-010-00000 16-11-111-010-00000 16-11-111-010-00000 16-11-111-010-00000 16-11-111-010-00000 16-11-111-010-00000 16-11-111-010-00000 16-11-111-010-00000 16-11-111-010-00000 16-11-111-010-00000 16-11-111-010-00000 16-11-111-010-00000 16-11-111-010-00000 16-11-111-010-00000 16-11-111-010-00000 16-11-111-010-00000 16-11-111-010-00000 16-11-111-010-00000 16-11-111-010-00000 16-11-111-010-00000 16-11-111-010-00000 16-11-111-010-00000 | 2011 W WASHINGTON BLVD 506 M MONTICELLO AVE 637 N TRUMBULL AVE 411 N RIDGEWAY AVE 416 N LAWNDALE AVE 428 N TROY ST 549 N LAWNDALE AVE 3738 W HURON ST 726 N HAMLIN AVE 738 N ST LOUIS AVE 615 N KEDZIE AVE 615 N KEDZIE AVE 619 N TROY ST 628 N RIDGEWAY AVE 525 N ALBANY AVE 525 N ALBANY AVE 526 N ALBANY AVE 527 N WADISON ST 1020 N WADISON ST 1021 W MADISON ST 1024 W WARREN BLVD 1126 W MADISON ST 1024 W WARREN BLVD 1127 S ACCRAMENTO BLVD 1127 S ACCRAMENTO BLVD 1128 W MONOE ST 10253 W MADISON ST 10292 W MADISON ST 10292 W MADISON ST 10292 W MADISON ST 10292 W MADISON ST 10293 W DARKE AVE 1034 W WAREN BLVD 1127 S ACCRAMENTO BLVD 1149 W MONOE ST 1035 W MADISON ST 1035 W MADISON ST 1035 W MADISON ST 1035 W MADISON ST 1036 W MADISON ST 1037 W MADISON ST 1037 W MADISON ST 1037 W MADISON ST 1038 W MADISON ST 1038 W MADISON ST 1039 N S FRANCISCO AVE 1049 W WILCOX ST 11310 W LAKE ST 1031 W HEFTH AVE 1112 W WALKIUT ST 1026 N CHRISTIANA AVE 1037 W HARKIN BLVD 1056 W WARREN BLVD 1056 W RAREN BLVD 1056 W R | Owned by City - | RT-4 RT-4 RT-4 RT-4 RT-4 RT-4 RS-3 RT-4 RT-4 RS-3 B3-1 RT-4 RS-3 RT-4 RS-3 RT-4 RS-3 RT-4 RT-3 RT-4 RT-3 RT-4 RT-3 RT-4 RT-3 RT-4 RT-4 RT-4 RT-4 RT-4 RT-4 RT-4 RT-4 | 27 NEAR WEST SIDE 27 HUMBOLDT PARK 27 NEAR WEST SIDE 27 NEAR WEST SIDE 27 NEAR WEST SIDE 27 HUMBOLDT PARK 27 EAST GARFIELD PARK 27 NEAR WEST SIDE 27 EAST GARFIELD PARK 27 NEAR WEST SIDE 27 EAST GARFIELD PARK 27 HUMBOLDT PARK 27 HUMBO | Partially Verified Verified Unverified Unverified Unverified Unverified Unverified Verified Unverified | 9/1/1977 |
| 17-07-327-014-0000 16-11-124-043-0000 16-11-124-007-0000 16-11-131-042-0000 16-11-131-043-0000 16-11-131-043-0000 16-11-104-029-0000 16-11-104-029-0000 16-11-104-029-0000 16-11-104-029-0000 16-11-104-009-0000 16-11-104-009-0000 16-11-104-009-0000 16-11-104-009-0000 16-11-104-009-0000 16-11-104-009-0000 16-11-104-009-0000 16-11-104-009-0000 17-18-103-009-0000 17-18-103-009-0000 17-18-103-009-0000 17-18-103-009-0000 18-13-111-003-00000 16-13-111-003-00000 16-13-111-003-00000 16-13-111-003-00000 16-13-111-003-00000 16-13-103-009-00000 16-13-103-009-00000 16-13-103-009-00000 16-13-103-009-00000 16-13-103-009-00000 16-13-103-009-00000 16-13-103-009-00000 16-13-103-009-00000 16-13-103-009-00000 16-13-103-009-00000 16-13-103-009-00000 16-13-103-009-00000 16-11-103-009-00000 16-11-103-009-00000 16-11-103-009-00000 16-11-103-009-00000 16-11-11-103-000000000000000000000000000 | 2011 W WASHINGTON BLVD 506 M MONTICELLO AVE 637 N TRUMBULL AVE 411 N RIDGEWAY AVE 416 N LAWNDALE AVE 428 N TROY ST 549 N LAWNDALE AVE 738 N HAWNDALE AVE 738 N HAWNDALE AVE 738 N ST LOUIS AVE 600 N CENTRAL PARK AVE 615 N KEDZIE AVE 619 N TROY ST 628 N RIDGEWAY AVE 525 N ALBANY AVE 525 N ALBANY AVE 526 N ALBANY AVE 526 N WADISON ST 1220 N NORTH BRANCH ST 2059 W MADISON ST 2054 W WARREN BLVD 2126 W MADISON ST 2937 W HADISON ST 2937 W MADISON ST 2927 W MADISON ST 2927 W MADISON ST 2927 W MADISON ST 2927 W MADISON ST 2938 W WARREN BLVD 127 S SACRAMENTO BLVD 1449 W MONROE ST 2555 W MADISON ST 2533 W WARREN BLVD 127 S SACRAMENTO BLVD 1449 W MONROE ST 2555 W MADISON ST 2533 W MADISON ST 2544 W WILLOX ST 3126 W LAKE ST 2432 W WARREN BLVD 2056 W MADISON ST 2137 N LAKE ST 2137 N LAKE ST 2137 N LAKE ST 2137 N HAMLIN AVE 2646 N RIDGEWAY AVE | Owned by City - | RT-4 RT-4 RT-4 RT-4 RT-4 RS-3 RT-4 RT-4 RS-3 RT-4 RT-4 RS-3 RT-4 RT-4 RS-3 RT-4 RT-4 RT-4 RT-1 RT-4 RT-1 RT-1 RT-1 RT-1 RT-1 RT-1 RT-1 RT-1 | 27 NEAR WEST SIDE 27 HUMBOLDT PARK 27 HAST SIDE 27 NEAR WEST SIDE 27 NEAR WEST SIDE 27 NEAR WEST SIDE 27 NEAR WEST SIDE 27 HUMBOLDT PARK 27 EAST GARFIELD PARK 27 EAST GARFIELD PARK 27 EAST GARFIELD PARK 28 FAST GARFIELD PARK 29 EAST GARFIELD PARK 20 EAST GARFIELD PARK 21 EAST GARFIELD PARK 27 EAST GARFIELD PARK 27 EAST GARFIELD PARK 28 FAST GARFIELD PARK 29 EAST GARFIELD PARK 21 EAST GARFIELD PARK 27 NEAR WEST SIDE 27 NEAR WEST SIDE 28 NEAR WEST SIDE 29 NEAR WEST SIDE 27 NEAR WEST SIDE 27 EAST GARFIELD PARK 27 HUMBOLDT PARK 27 H | Partially Verified Verified Unverified | 9/1/1977 |

| 16-11-116-021-0000 16-11-113-021-0000 | | | | | | |
|-------------------------------------------------------------------------------------------------------------------------------------------------------------------------------------------------------------------------------------------------------------------------------------------------------------------------------------------------------------------------------------------------------------------------------------------------------------------------------------------------------------------------------------------------------------------------------------------------------------------------------------------------------------------------------------------------------------------------------------------------------------------------------------------------------------------------------------------------------------------------------------------------------------------------------|------------------------------------------------------------------------------------------------------------------------------------------------------------------------------------------------------------------------------------------------------------------------------------------------------------------------------------------------------------------------------------------------------------------------------------------------------------------------------------------------------------------------------------------------------------------------------------------------------------------------------------------------------------------------------------------------------------------------------------------------------------------------------------------------------------------------------------------------------|-------------------------------------------------------------------------------------------------------------------------------------------------------------------------------------------------------------------------------------------------------------------------------------------------------------------------------------------------------------------------------------------------------------------------------------------------------------------------------------------------------------------------------------------------------------------------------------------------------------------------------------------------------------------------------------------------------------------------------------------------------------------------------------------------------------------------------------------------------------------------------------------------------------------------------------------------------------|------------------------------------------------------------------------------------------------------------------------------------------------------------------------------------------------------------------------------------------------------------------------------------------------------------------------------------------------------------------------------------------------------------------------------------------------------------------------------------------------------------------------------------------------------------------------------------------------------------------------------------------------------------------------------------------------------------------------------------------------------------------------------------------------------------------------------------|--------------------------------------------------------------------------------------------------------------------------------------------------------------------------------------------------------------------------------------------------------------------------------------------------------------------------------------------------------------------------------------------------------------------------------------------------------------------------------------------------------------------------------------------------------------------------------------------------------------------------------------------------------------------------------------------------------------------------------------------------------------------------------------------------------------------------------------------------------------------------------------------------------------------------------------------------------------------------------------------------------------------------------------------------------------------------------------------------------------------------------------------------------------------------------------------------------------------------------------------------------------------------------------------------------------------------------------------------------------------------------------------------------------------------------------------------------------------------------------------------------------------------------------------------------------------------------------------------------------------------------------------------------------------------------------------------------------------------------------------------------------------------------------------------------------------------------------------------------------------------------------------------------------------------------------------------------------------------------------------------------------------------------------------------------------------------------------------------------------------------------|----------------------------------------------------------------------------------------------------------------------------------------------------------------------------------------------------------------------------------------------------------------------------------------------------------------------------------------------------------------------------------------------------------------------------------------------------------------------------------------------------------------------------------------------------------------------------------------------------------------------------------------------------------------------------------------------------------------------------------------------------------------------------------------------------------------------------------------------------------------------------------------------------------------------------------------------------------------------------------------------------------------------------------------------------------------------------------------------------------------------------------------------------------------------------------------------------------------------------------------------------------------------------------------------------------------------------------------------------------------------------------------------------------------------------------------------------------------------------------------------------------------------------------------------------------------------------------------------------------------------------------------------------------------------------------------------------------------------------------------------------------------------------------------------------------------------------------------------------------------------------------------------------------------------------------------------------------------------------------------------------------------------------------------------------------------------------------------------------------------------------------------------------------------------------------------------------------------------------------------------------------------------------------------------------------------------------------------------------------------------------------------------------------------------------------------------------------------------------------|-------------------------------------------------------------------------------------------------------------------------------------------------------------------------------------------------------------------------------------------------------------------------------------------------------------------------------------------------------------------------------------------------------------------------------------------------------------------------------------------------------------------------------------------------------------------------------------------------------------------------------------------------------------------------------------------------------------------------------------------------------------------------------------------------------------------------------------------------------------------------------------------------------------------------------------------------------------------------------------------------------------------------------------------------------------------------------------------------------------------------------------------------------------------------------------------------------------------------------------------------------------------------------------------------------------------------------------------------------------------------------------------------------------------------------------------------------------------------------------------------------------------------------------------------------------------------------------------------------------------------------------------------------------------------------------------------------------------------------------------------------------------------------------------------------------------------------------------------------------------------------------------------------------------------------------------------------------------------------------------------------------------------------------------------------------------------------------------------------------------------------|
| 16-11-113-021-0000 | 3652 W OHIO ST | Owned by City - | RT-4 | 27 HUMBOLDT PARK | Unverified | - |
| | 623 N AVERS AVE | Owned by City - | RS-3 | 27 HUMBOLDT PARK | Unverified | |
| 17-07-329-017-0000 | 2215 W WARREN BLVD | Owned by City - | RT-4 | 27 NEAR WEST SIDE | Verified | 5/17/1994 - |
| 17-07-329-039-0000 | 2212 W MADISON ST | Owned by City Y | B1-3 | 27 NEAR WEST SIDE | Partially Verified | |
| 17-18-113-012-0000 | 2343 W ADAMS ST | Owned by City - | RM-5 | 27 NEAR WEST SIDE | Verified | 7/18/2014 - |
| 16-12-421-062-0000 | 2759 W WASHINGTON BLVD | Owned by City - | RT-4 | 27 EAST GARFIELD PARK | Verified | 3/4/1999 - |
| 16-12-421-065-0000 | 2753 W WASHINGTON BLVD | Owned by City - | RT-4 | 27 EAST GARFIELD PARK | Verified | 3/4/1999 - |
| 17-04-303-020-0000 | 1160 N LARRABEE ST | Owned by City - | C1-2 | 27 NEAR NORTH SIDE | Verified | 12/24/2003 - |
| 16-12-419-014-0000 | 2547 W MAYPOLE AVE | Owned by City - | M1-1 | 27 NEAR WEST SIDE | Verified | 5/3/1988 - |
| 16-02-329-045-0000 | 3734 W CHICAGO AVE | Owned by City - | B3-2 | 27 HUMBOLDT PARK | Unverified | - |
| 16-12-320-003-0000 | 3047 W LAKE ST | Owned by City - | M1-2 | 27 EAST GARFIELD PARK | Verified | 1/6/1999 - |
| 16-12-320-004-0000 | 3045 W LAKE ST | Owned by City - | M1-2 | 27 EAST GARFIELD PARK | Verified | 1/6/1999 - |
| 17-18-109-014-0000 | 2152 W ADAMS ST | Owned by City - | RM-5 | 27 NEAR WEST SIDE | Partially Verified | 11/18/1966 - |
| 17-18-117-030-0000 | 210 S HOYNE AVE | Owned by City - | RM-5 | 27 NEAR WEST SIDE | Verified | 11/4/1994 - |
| 16-13-108-031-0000 | 2938 W WILCOX ST | Owned by City - | RT-4 | 27 EAST GARFIELD PARK | Unverified | 11/4/1554 |
| | | | | | | - |
| 16-13-109-010-0000 | 2833 W MONROE ST | Owned by City - | RT-4 | 27 EAST GARFIELD PARK | Unverified | - |
| 16-12-427-011-0000 | 2541 W WARREN BLVD | Owned by City - | RT-4 | 27 NEAR WEST SIDE | Unverified | - |
| 16-13-201-014-0000 | 2626 W MONROE ST | Owned by City - | RM-5 | 27 EAST GARFIELD PARK | Unverified | - |
| 16-13-103-015-0000 | 2905 W MADISON ST | Owned by City - | C1-2 | 27 EAST GARFIELD PARK | Unverified | - |
| 16-13-103-040-0000 | 2900 W FIFTH AVE | Owned by City - | C1-2 | 27 EAST GARFIELD PARK | Unverified | - |
| 16-12-320-002-0000 | 3049 W LAKE ST | Owned by City - | M1-2 | 27 EAST GARFIELD PARK | Verified | 12/6/1998 - |
| 16-12-322-005-0000 | 2845 W LAKE ST | Owned by City - | M1-2 | 27 EAST GARFIELD PARK | Unverified | - |
| 16-13-106-010-0000 | 2821 W FIFTH AVE | Owned by City - | C1-2 | 27 EAST GARFIELD PARK | Unverified | - |
| 17-07-320-004-0000 | 2345 W MAYPOLE AVE | Owned by City - | C1-2 | 27 NEAR WEST SIDE | Unverified | - |
| 16-13-203-003-0000 | 2453 W MADISON ST | Owned by City - | B3-3 | 27 NEAR WEST SIDE | Unverified | - |
| 16-13-205-032-0000 | 2622 W WILCOX ST | Owned by City - | M1-2 | 27 EAST GARFIELD PARK | Unverified | - |
| 16-13-209-011-0000 | 2635 W WILCOX ST | Owned by City - | M1-2 | 27 EAST GARFIELD PARK | Unverified | - |
| 16-13-209-013-0000 | 2629 W WILCOX ST | Owned by City - | M1-2 | 27 EAST GARFIELD PARK | Unverified | = = |
| 16-13-209-014-0000 | 2621 W WILCOX ST | Owned by City - | M1-2 | 27 EAST GARFIELD PARK | Unverified | - |
| 16-12-312-021-0000 | 3118 W LAKE ST | Owned by City - | M1-3 | 27 EAST GARFIELD PARK | Unverified | _ |
| 16-12-312-035-0000 | 216 N ALBANY AVE | Owned by City - | RT-4 | 27 EAST GARFIELD PARK | Unverified | _ |
| 16-12-416-016-0000 | 2523 W LAKE ST | Owned by City - | PMD 4 | 27 NEAR WEST SIDE | Unverified | _ |
| 16-12-416-036-0000 | 2540 W MAYPOLE AVE | Owned by City - | PMD 4 | 27 NEAR WEST SIDE | Unverified | _ |
| 16-13-121-005-0000 | 2947 W JACKSON BLVD | Owned by City - | RT-4 | 27 EAST GARFIELD PARK | Unverified | |
| 16-12-416-011-0000 | 2547 W JACKSON BEVB 2547 W LAKE ST | | PMD 4 | 27 NEAR WEST SIDE | Partially Verified | 4/9/1986 - |
| 16-02-321-046-0000 | 902 N RIDGEWAY AVE | Owned by City - Owned by City - | RS-3 | 27 HUMBOLDT PARK | Unverified | 4/3/1380 - |
| | | , , | R3-3 B3-2 | 27 HUMBOLDT PARK | | - |
| 16-12-106-008-0000 | 525 N KEDZIE AVE | | | | Unverified | - |
| 16-11-123-004-0000 | 3713 W OHIO ST | Owned by City - | RT-4 | 27 HUMBOLDT PARK | Unverified | |
| 16-12-428-035-0000 | 2433 W WARREN BLVD | Owned by City - | RM-5 | 27 NEAR WEST SIDE | Partially Verified | 06/16/1888 - |
| 16-13-209-039-0000 | 2606 W ADAMS ST | Owned by City - | PD 843 | 27 EAST GARFIELD PARK | Unverified | - |
| 16-13-122-029-0000 | 2910 W VAN BUREN ST | Owned by City - | C1-3 | 27 EAST GARFIELD PARK | Verified | 12/12/1975 - |
| 16-11-202-001-0000 | 3457 W CHICAGO AVE | Owned by City - | B3-1 | 27 HUMBOLDT PARK | Unverified | = = |
| 16-12-416-042-0000 | 2526 W MAYPOLE AVE | Owned by City - | PMD 4 | 27 NEAR WEST SIDE | Unverified | - |
| 16-12-416-008-0000 | 2555 W LAKE ST | Owned by City - | PMD 4 | 27 NEAR WEST SIDE | Unverified | - |
| 16-11-207-019-0000 | 708 N KEDZIE AVE | Owned by City - | B3-2 | 27 HUMBOLDT PARK | Unverified | - |
| 16-12-416-051-0000 | 2567 W MAYPOLE AVE | Owned by City - | M1-1 | 27 NEAR WEST SIDE | Partially Verified | 7/15/2004 - |
| 16-12-317-010-0000 | 3131 W LAKE ST | Owned by City - | C3-1 | 27 EAST GARFIELD PARK | Unverified | - |
| 16-11-131-021-0000 | 413 N RIDGEWAY AVE | Owned by City - | RT-4 | 27 HUMBOLDT PARK | Partially Verified | 9/26/1979 - |
| 16-12-109-009-0000 | 425 N KEDZIE AVE | Owned by City - | B3-2 | 27 HUMBOLDT PARK | Partially Verified | 4/17/1995 - |
| 16-11-132-006-0000 | 445 N LAWNDALE AVE | Owned by City - | RT-4 | 27 HUMBOLDT PARK | Unverified | - |
| 16-11-226-006-0000 | 3433 W FRANKLIN BLVD | Owned by City - | RM-5 | 27 HUMBOLDT PARK | Verified | 3/19/1997 - |
| 16-11-132-004-0000 | 3653 W FERDINAND ST | Owned by City - | RT-4 | 27 HUMBOLDT PARK | Partially Verified | 3/30/1972 - |
| 16-11-124-030-0000 | 546 N MONTICELLO AVE | Owned by City - | RT-4 | 27 HUMBOLDT PARK | Unverified | - |
| 16-11-124-028-0000 | 552 N MONTICELLO AVE | Owned by City - | RT-4 | 27 HUMBOLDT PARK | Unverified | _ |
| 16-11-114-023-0000 | 652 N RIDGEWAY AVE | Owned by City - | RT-4 | 27 HUMBOLDT PARK | Unverified | _ |
| 16-11-210-041-0000 | 651 N ST LOUIS AVE | Owned by City - | RS-3 | 27 HUMBOLDT PARK | Partially Verified | 7/9/2018 - |
| 16-11-200-009-0000 | 731 N CENTRAL PARK AVE | | RT-4 | 27 HUMBOLDT PARK | Unverified | 7/3/2018 - |
| | | Owned by City - | RT-4 | 27 HUMBOLDT PARK | | - |
| 16-11-116-023-0000 | 3648 W OHIO ST | Owned by City - | RS-3 | 27 HUMBOLDT PARK | Unverified | |
| 16-12-108-011-0000 | 529 N ALBANY AVE | Owned by City - | | | Unverified | - |
| 16-12-307-005-0000 | 2848 W FULTON ST | Owned by City - | RT-4 | 27 EAST GARFIELD PARK | Unverified | - |
| 17-17-102-006-0000 | 1451 W MADISON ST | Owned by City Y | C2-2 | 27 NEAR WEST SIDE | Partially Verified | - |
| 17-17-102-024-0000 | 24 S LOOMIS ST | Owned by City Y | C2-2 | 27 NEAR WEST SIDE | Partially Verified | - |
| 17-17-102-041-0000 | 1416 W MONROE ST | Owned by City Y | C2-2 | 27 NEAR WEST SIDE | Partially Verified | - |
| 17-17-102-009-0000 | 1429 W MADISON ST | Owned by City Y | C2-2 | 27 NEAR WEST SIDE | Partially Verified | - |
| 17-18-103-025-0000 | 2055 W MADISON ST | Owned by City - | B1-3 | 27 NEAR WEST SIDE | Verified | 2/23/1990 - |
| 17-17-102-011-0000 | 1419 W MADISON ST | Owned by City Y | C2-2 | | Partially Verified | |
| 17-07-329-036-0000 | 2218 W MADISON ST | Owned by City Y | | 27 NEAR WEST SIDE | | |
| 17-17-102-018-0000 | | | RT-4 | 27 NEAR WEST SIDE | Partially Verified | - |
| 17-17-102-018-0000 | 1401 W MADISON ST | Owned by City Y | RT-4 C2-2 | 27 NEAR WEST SIDE 27 NEAR WEST SIDE | | |
| 16-13-202-002-0000 | 1401 W MADISON ST 2565 W MADISON ST | | | 27 NEAR WEST SIDE | Partially Verified | 10/22/1998 - |
| 16-13-202-002-0000 16-02-329-019-0000 | 2565 W MADISON ST 854 N RIDGEWAY AVE | Owned by City Y Owned by City - Owned by City - | C2-2 C1-2 RM-5 | 27 NEAR WEST SIDE 27 NEAR WEST SIDE 27 NEAR WEST SIDE 27 HUMBOLDT PARK | Partially Verified Partially Verified Verified Unverified | 10/22/1998 - |
| 16-13-202-002-0000 16-02-329-019-0000 16-12-320-006-0000 | 2565 W MADISON ST 854 N RIDGEWAY AVE 3035 W LAKE ST | Owned by City - Owned by City - Owned by City - Owned by City - | C2-2 C1-2 RM-5 M1-2 | 27 NEAR WEST SIDE 27 NEAR WEST SIDE 27 NEAR WEST SIDE 27 HUMBOLDT PARK 27 EAST GARFIELD PARK | Partially Verified Partially Verified Verified Unverified Verified | |
| 16-13-202-002-0000 16-02-329-019-0000 16-12-320-006-0000 16-02-313-036-0000 | 2565 W MADISON ST 854 N RIDGEWAY AVE 3035 W LAKE ST 1024 N RIDGEWAY AVE | Owned by City Y Owned by City - Owned by City - Owned by City - Owned by City - | C2-2 C1-2 RM-5 M1-2 RS-3 | 27 NEAR WEST SIDE 27 NEAR WEST SIDE 27 NEAR WEST SIDE 27 HUMBOLDT PARK 27 EAST GARFIELD PARK 27 HUMBOLDT PARK | Partially Verified Partially Verified Verified Unverified Verified Unverified Unverified | 10/22/1998 - - - 1/6/1999 - |
| 16-13-202-002-0000 16-02-329-019-0000 16-12-320-006-0000 | 2565 W MADISON ST 854 N RIDGEWAY AVE 3035 W LAKE ST 1024 N RIDGEWAY AVE 2120 W MONROE ST | Owned by City Y Owned by City - | C2-2 C1-2 RM-5 M1-2 RS-3 PD 575 | 27 NEAR WEST SIDE 27 NEAR WEST SIDE 27 NEAR WEST SIDE 27 HUMBOLDT PARK 27 EAST GARFIELD PARK | Partially Verified Partially Verified Verified Unverified Verified Unverified Partially Verified | 10/22/1998 - |
| 16-13-202-002-0000 16-02-329-019-0000 16-12-320-006-0000 16-02-313-036-0000 17-18-102-051-0000 16-13-201-008-0000 | 2565 W MADISON ST 884 N RIDGEWAY AVE 3035 W LAKE ST 1024 N RIDGEWAY AVE 2120 W MONROE ST 2662 W MONROE ST | Owned by City Y Owned by City - | C2-2 C1-2 RM-5 M1-2 RS-3 PD 575 RM-5 | 27 NEAR WEST SIDE 27 NEAR WEST SIDE 27 NEAR WEST SIDE 27 HUMBOLDT PARK 27 EAST GARFIELD PARK 27 HUMBOLDT PARK 27 NEAR WEST SIDE 27 EAST GARFIELD PARK | Partially Verified Partially Verified Verified Unverified Verified Unverified Partially Verified Unverified | 10/22/1998 - - - 1/6/1999 - |
| 16-13-202-002-0000 16-02-329-019-0000 16-12-320-006-0000 16-02-313-036-0000 17-18-102-051-0000 | 2565 W MADISON ST 854 N RIDGEWAY AVE 3035 W LAKE ST 1024 N RIDGEWAY AVE 2120 W MONROE ST | Owned by City Y Owned by City - | C2-2 C1-2 RM-5 M1-2 RS-3 PD 575 | 27 NEAR WEST SIDE 27 NEAR WEST SIDE 27 NEAR WEST SIDE 27 HUMBOLDT PARK 27 EAST GARFIELD PARK 27 HUMBOLDT PARK 27 HUMBOLDT PARK 27 NEAR WEST SIDE | Partially Verified Partially Verified Verified Unverified Verified Unverified Partially Verified | 10/22/1998 - - - 1/6/1999 - |
| 16-13-202-002-0000 16-02-329-019-0000 16-12-320-006-0000 16-02-313-036-0000 17-18-102-051-0000 16-13-201-008-0000 | 2565 W MADISON ST 884 N RIDGEWAY AVE 3035 W LAKE ST 1024 N RIDGEWAY AVE 2120 W MONROE ST 2662 W MONROE ST | Owned by City Y Owned by City - | C2-2 C1-2 RM-5 M1-2 RS-3 PD 575 RM-5 | 27 NEAR WEST SIDE 27 NEAR WEST SIDE 27 NEAR WEST SIDE 27 HUMBOLDT PARK 27 EAST GARFIELD PARK 27 HUMBOLDT PARK 27 NEAR WEST SIDE 27 EAST GARFIELD PARK | Partially Verified Partially Verified Verified Unverified Verified Unverified Partially Verified Unverified | 10/22/1998 - - - 1/6/1999 - |
| 16-13-202-002-0000 16-02-329-019-0000 16-12-320-006-0000 16-02-313-036-0000 17-18-102-051-0000 16-13-201-008-0000 16-13-103-011-0000 | 2565 W MADISON ST 854 N RIDGEWAY AVE 3035 W LAKE ST 1024 N RIDGEWAY AVE 2120 W MONROE ST 2662 W MONROE ST 2921 W MADISON ST | Owned by City Y Owned by City - | C2-2 C1-2 RM-5 M1-2 RS-3 PD 575 RM-5 C1-2 | 27 NEAR WEST SIDE 27 NEAR WEST SIDE 27 NEAR WEST SIDE 27 HUMBOLDT PARK 27 EAST GARFIELD PARK 27 NEAR WEST SIDE 27 HUMBOLDT PARK 27 NEAR WEST SIDE 27 EAST GARFIELD PARK 27 EAST GARFIELD PARK 27 EAST GARFIELD PARK | Partially Verified Partially Verified Verified Unverified Verified Unverified Partially Verified Unverified Unverified | 10/22/1998 - - - 1/6/1999 - |
| 16-13-202-002-0000 16-02-329-019-0000 16-12-320-006-0000 16-02-313-036-0000 17-18-102-051-0000 16-13-201-008-0000 16-13-103-011-0000 16-13-103-012-0000 | 2565 W MADISON ST 854 N RIDGEWAY AVE 3035 W LAKE ST 1024 N RIDGEWAY AVE 2120 W MONROE ST 2662 W MONROE ST 2921 W MADISON ST 2915 W MADISON ST | Owned by City | C2-2 C1-2 RM-5 M1-2 RS-3 PD 575 RM-5 C1-2 | 27 NEAR WEST SIDE 27 NEAR WEST SIDE 27 NEAR WEST SIDE 27 HUMBOLDT PARK 27 EAST GARFIELD PARK 27 HUMBOLDT PARK 27 NEAR WEST SIDE 27 EAST GARFIELD PARK | Partially Verified Partially Verified Verified Unverified Verified Unverified Partially Verified Unverified Unverified Unverified Unverified Unverified | 10/22/1998 - 1/6/1999 - 1/6/1999 - 4/6/1970 |
| 16-13-202-002-0000 16-02-329-019-0000 16-12-320-006-0000 16-02-313-036-0000 17-18-102-051-0000 16-13-201-008-0000 16-13-103-011-0000 16-13-103-011-0000 16-13-201-015-0000 | 2565 W MADISON ST 854 N RIDGEWAY AVE 3035 W LAKE ST 1024 N RIDGEWAY AVE 2120 W MONROE ST 2662 W MONROE ST 2921 W MADISON ST 2915 W MADISON ST 2624 W MONROE ST | Owned by City Y Owned by City - | C2-2 C1-2 RM-5 M1-2 RS-3 PD 575 RM-5 C1-2 C1-2 RM-5 | 27 NEAR WEST SIDE 27 NEAR WEST SIDE 27 NEAR WEST SIDE 27 HUMBOLDT PARK 27 EAST GARFIELD PARK 27 HUMBOLDT PARK 27 HEAR WEST SIDE 27 EAST GARFIELD PARK | Partially Verified Partially Verified Verified Unverified Verified Unverified Partially Verified Unverified Unverified Unverified Unverified Unverified Unverified Unverified | 10/22/1998 - 1/6/1999 - 1/6/1999 - 4/6/1970 |
| 16-13-202-002-0000 16-02-329-019-0000 16-12-320-006-0000 16-02-313-036-0000 17-18-102-051-0000 16-13-201-008-0000 16-13-103-011-0000 16-13-103-012-0000 16-13-103-014-0000 16-13-103-014-0000 | 2565 W MADISON ST 854 N RIDGEWAY AVE 3035 W LAKE ST 1024 N RIDGEWAY AVE 2120 W MONROE ST 2662 W MONROE ST 2921 W MADISON ST 2915 W MADISON ST 2624 W MONROE ST 2999 W MADISON ST | Owned by City Y Owned by City - | C2-2 C1-2 RM-5 M1-2 RS-3 PD 575 RM-5 C1-2 C1-2 RM-5 C1-2 | 27 NEAR WEST SIDE 27 NEAR WEST SIDE 27 NEAR WEST SIDE 27 HUMBOLDT PARK 27 EAST GARFIELD PARK 27 NEAR WEST SIDE 27 HUMBOLDT PARK 27 NEAR WEST SIDE 27 EAST GARFIELD PARK | Partially Verified Partially Verified Verified Unverified Verified Unverified Partially Verified Unverified | 10/22/1998 - 1/6/1999 - 1/6/1999 - 4/6/1970 |
| 16-13-202-002-0000 16-02-329-019-0000 16-02-313-030-0000 17-18-102-051-0000 16-13-201-008-0000 16-13-103-011-0000 16-13-103-012-0000 16-13-103-011-0000 16-13-103-011-0000 16-13-201-015-0000 16-13-201-015-0000 16-13-202-000000 | 2565 W MADISON ST 854 N RIDGEWAY AVE 3035 W LAKE ST 1024 N RIDGEWAY AVE 2120 W MONROE ST 2662 W MONROE ST 2921 W MADISON ST 2915 W MADISON ST 2624 W MONROE ST 2909 W MADISON ST 2624 W MONROE ST 2909 W MONROE ST 2843 W LAKE ST | Owned by City 9 Owned by City - | C2-2 C1-2 RM-5 M1-2 RS-3 PD 575 RM-5 C1-2 C1-2 RM-5 C1-2 RM-5 M1-2 | 27 NEAR WEST SIDE 27 NEAR WEST SIDE 27 NEAR WEST SIDE 27 HUMBOLDT PARK 27 EAST GARFIELD PARK 27 HUMBOLDT PARK 27 HUMBOLDT PARK 27 NEAR WEST SIDE 27 EAST GARFIELD PARK | Partially Verified Partially Verified Verified Unverified Verified Unverified Partially Verified Unverified | 10/22/1998 - 1/6/1999 - 1/6/1999 - 4/6/1970 |
| 16-13-202-002-0000 16-02-329-019-0000 16-02-313-036-0000 17-18-102-051-0000 16-13-101-008-0000 16-13-103-011-0000 16-13-103-011-0000 16-13-103-012-0000 16-13-103-014-0000 16-13-201-016-0000 16-13-201-016-0000 16-13-201-016-0000 16-13-322-006-0000 16-13-103-046-0000 | 2565 W MADISON ST 854 N RIDGEWAY AVE 3035 W LAKE ST 1024 N RIDGEWAY AVE 2120 W MONROE ST 2662 W MONROE ST 2921 W MADISON ST 2915 W MADISON ST 2915 W MADISON ST 2924 W MONROE ST 2909 W MADISON ST 2622 W MONROE ST 2843 W LAKE ST 2957 W MADISON ST | Owned by City | C2-2 C1-2 RM-5 M1-2 RS-3 PD 575 RM-5 C1-2 C1-2 RM-5 C1-2 RM-5 C1-2 RM-5 C1-2 | 27 NEAR WEST SIDE 27 NEAR WEST SIDE 27 NEAR WEST SIDE 27 HUMBOLDT PARK 27 EAST GARFIELD PARK 27 HUMBOLDT PARK 27 NEAR WEST SIDE 28 EAST GARFIELD PARK 27 EAST GARFIELD PARK 27 EAST GARFIELD PARK 27 EAST GARFIELD PARK 28 EAST GARFIELD PARK 29 EAST GARFIELD PARK 21 EAST GARFIELD PARK 22 EAST GARFIELD PARK 23 EAST GARFIELD PARK 24 EAST GARFIELD PARK 25 EAST GARFIELD PARK 26 EAST GARFIELD PARK 27 EAST GARFIELD PARK 27 EAST GARFIELD PARK 28 EAST GARFIELD PARK 29 EAST GARFIELD PARK 21 EAST GARFIELD PARK 21 EAST GARFIELD PARK 21 EAST GARFIELD PARK 22 EAST GARFIELD PARK 23 EAST GARFIELD PARK 24 EAST GARFIELD PARK 25 EAST GARFIELD PARK 26 EAST GARFIELD PARK 27 EAST GARFIELD PARK | Partially Verified Partially Verified Verified Unverified Verified Unverified Unverified Unverified Unverified Unverified Unverified Unverified Unverified Unverified Unverified Unverified Unverified Unverified Unverified Unverified Unverified Unverified Unverified Unverified Unverified Unverified Unverified Unverified Unverified Unverified Unverified Unverified Unverified Unverified Unverified Unverified Unverified Unverified Unverified Unverified Unverified Unverified Unverified Unverified Unverified Unverified Unverified Unverified Unverified Unverified Unverified Unverified Unverified Unverified Unverified Unverified Unverified Unverified Unverified Unverified Unverified Unverified Unverified Unverified Unverified Unverified Unverified Unverified Unverified Unverified Unverified Unverified Unverified Unverified Unverified Unverified Unverified Unverified Unverified Unverified Unverified Unverified Unverified Unverified Unverified Unverified Unverified Unverified Unverified Unverified Unverified Unverified Unverified Unverified Unverified Unverified Unverified Unverified Unverified Unverified Unverified Unverified Unverified Unverified Unverified Unverified Unverified Unverified Unverified Unverified Unverified Unverified Unverified Unverified Unverified Unverified Unverified Unverified Unverified Unverified Unverified Unverified Unverified Unverified Unverified Unverified Unverified Unverified Unverified Unverified Unverified Unverified Unverified Unverified Unverified Unverified Unverified Unverified Unverified Unverified Unverified Unverified Unverified Unverified Unverified Unverified Unverified Unverified Unverified Unverified Unverified Unverified Unverified Unverified Unverified Unverified Unverified Unverified Unverified Unverified Unverified Unverified Unverified Unverified Unverified Unverified Unverified Unverified Unverified Unveri | 10/22/1998 - 1/6/1999 - 1/6/1999 - 4/6/1970 |
| 16-13-202-002-0000 16-02-329-019-0000 16-02-313-036-0000 17-18-102-051-0000 16-13-201-008-0000 16-13-103-011-0000 16-13-201-015-0000 16-13-201-015-0000 16-13-201-015-0000 16-13-201-015-0000 16-13-201-016-0000 16-13-201-016-0000 16-13-105-0010000 16-13-105-00100000000000000000000000000000 | 2565 W MADISON ST 854 N RIDGEWAY AVE 3035 W LAKE ST 1024 N RIDGEWAY AVE 2120 W MONROE ST 2662 W MONROE ST 2911 W MADISON ST 2915 W MADISON ST 2915 W MADISON ST 2624 W MONROE ST 2909 W MADISON ST 2622 W MONROE ST 2843 W LAKE ST 2855 W MADISON ST 2855 W MADISON ST | Owned by City | C2-2 C1-2 RM-5 M1-2 RS-3 PD 575 RM-5 C1-2 C1-2 RM-5 C1-2 RM-5 C1-2 RM-5 C1-2 | 27 NEAR WEST SIDE 27 NEAR WEST SIDE 27 NEAR WEST SIDE 27 NEAR WEST SIDE 27 HUMBOLDT PARK 27 EAST GARRIELD PARK 27 NEAR WEST SIDE 27 EAST GARRIELD PARK 28 EAST GARRIELD PARK 29 EAST GARRIELD PARK 21 EAST GARRIELD PARK 22 EAST GARRIELD PARK 23 EAST GARRIELD PARK 24 EAST GARRIELD PARK 25 EAST GARRIELD PARK 26 EAST GARRIELD PARK 27 EAST GARRIELD PARK 27 EAST GARRIELD PARK 28 EAST GARRIELD PARK 29 EAST GARRIELD PARK 21 EAST GARRIELD PARK 21 EAST GARRIELD PARK 21 EAST GARRIELD PARK | Partially Verified Partially Verified Verified Unverified Verified Unverified Partially Verified Unverified | 10/22/1998 - 1/6/1999 - 1/6/1999 - 4/6/1970 |
| 16-13-202-002-0000 16-02-329-019-0000 16-12-320-006-0000 16-02-313-036-0000 17-18-102-051-0000 16-13-103-011-0000 16-13-103-011-0000 16-13-103-011-0000 16-13-201-015-0000 16-13-201-015-0000 16-13-201-015-0000 16-13-103-014-0000 16-13-103-014-0000 16-13-103-010-0000 16-13-103-010-0000 17-07-319-016-0000 | 2565 W MADISON ST 854 N RIDGEWAY AVE 3035 W LAKE ST 1024 N RIDGEWAY AVE 2120 W MONROE ST 2662 W MONROE ST 2921 W MADISON ST 2915 W MADISON ST 2915 W MADISON ST 2624 W MONROE ST 2909 W MADISON ST 2624 W MONROE ST 2909 W MADISON ST 2622 W MONROE ST 2843 W LAKE ST 2957 W MADISON ST 2855 W MADISON ST 2007 W LAKE ST | Owned by City | C2-2 C1-2 RM-5 M1-2 RS-3 PD 575 RM-5 C1-2 C1-2 RM-5 C1-2 RM-5 C1-2 RM-5 C1-2 | 27 NEAR WEST SIDE 27 NEAR WEST SIDE 27 NEAR WEST SIDE 27 HUMBOLDT PARK 27 EAST GARFIELD PARK 27 HUMBOLDT PARK 27 NEAR WEST SIDE 28 EAST GARFIELD PARK 27 EAST GARFIELD PARK 27 EAST GARFIELD PARK 27 EAST GARFIELD PARK 28 EAST GARFIELD PARK 29 EAST GARFIELD PARK 21 EAST GARFIELD PARK 22 EAST GARFIELD PARK 23 EAST GARFIELD PARK 24 EAST GARFIELD PARK 25 EAST GARFIELD PARK 26 EAST GARFIELD PARK 27 EAST GARFIELD PARK 27 EAST GARFIELD PARK 28 EAST GARFIELD PARK 29 EAST GARFIELD PARK 21 EAST GARFIELD PARK 21 EAST GARFIELD PARK 21 EAST GARFIELD PARK 22 EAST GARFIELD PARK 23 EAST GARFIELD PARK 24 EAST GARFIELD PARK 25 EAST GARFIELD PARK 26 EAST GARFIELD PARK 27 EAST GARFIELD PARK | Partially Verified Partially Verified Verified Unverified Verified Unverified Unverified Unverified Unverified Unverified Unverified Unverified Unverified Unverified Unverified Unverified Unverified Unverified Unverified Unverified Unverified Unverified Unverified Unverified Unverified Unverified Unverified Unverified Unverified Unverified Unverified Unverified Unverified Unverified Unverified Unverified Unverified Unverified Unverified Unverified Unverified Unverified Unverified Unverified Unverified Unverified Unverified Unverified Unverified Unverified Unverified Unverified Unverified Unverified Unverified Unverified Unverified Unverified Unverified Unverified Unverified Unverified Unverified Unverified Unverified Unverified Unverified Unverified Unverified Unverified Unverified Unverified Unverified Unverified Unverified Unverified Unverified Unverified Unverified Unverified Unverified Unverified Unverified Unverified Unverified Unverified Unverified Unverified Unverified Unverified Unverified Unverified Unverified Unverified Unverified Unverified Unverified Unverified Unverified Unverified Unverified Unverified Unverified Unverified Unverified Unverified Unverified Unverified Unverified Unverified Unverified Unverified Unverified Unverified Unverified Unverified Unverified Unverified Unverified Unverified Unverified Unverified Unverified Unverified Unverified Unverified Unverified Unverified Unverified Unverified Unverified Unverified Unverified Unverified Unverified Unverified Unverified Unverified Unverified Unverified Unverified Unverified Unverified Unverified Unverified Unverified Unverified Unverified Unverified Unverified Unverified Unverified Unverified Unverified Unverified Unverified Unverified Unverified Unverified Unverified Unverified Unverified Unverified Unverified Unverified Unverified Unverified Unverified Unverified Unveri | 10/22/1998 - 1/6/1999 - 1/6/1999 - 4/6/1970 |
| 16-13-202-002-0000 16-02-329-019-0000 16-02-313-036-0000 17-18-102-051-0000 16-13-201-008-0000 16-13-103-011-0000 16-13-201-015-0000 16-13-201-015-0000 16-13-201-015-0000 16-13-201-015-0000 16-13-201-016-0000 16-13-201-016-0000 16-13-105-0010000 16-13-105-00100000000000000000000000000000 | 2565 W MADISON ST 854 N RIDGEWAY AVE 3035 W LAKE ST 1024 N RIDGEWAY AVE 2120 W MONROE ST 2662 W MONROE ST 2911 W MADISON ST 2915 W MADISON ST 2915 W MADISON ST 2624 W MONROE ST 2909 W MADISON ST 2622 W MONROE ST 2843 W LAKE ST 2855 W MADISON ST 2855 W MADISON ST | Owned by City | C2-2 C1-2 RM-5 M1-2 RS-3 PD 575 RM-5 C1-2 C1-2 RM-5 M1-2 C1-2 C1-2 C1-2 C1-2 C1-2 | 27 NEAR WEST SIDE 27 NEAR WEST SIDE 27 NEAR WEST SIDE 27 NEAR WEST SIDE 27 HUMBOLDT PARK 27 EAST GARFIELD PARK 27 HUMBOLDT PARK 27 HUMBOLDT PARK 27 HUMBOLDT PARK 27 EAST GARFIELD PARK 28 EAST GARFIELD PARK 27 EAST GARFIELD PARK 27 EAST GARFIELD PARK 28 EAST GARFIELD PARK 29 EAST GARFIELD PARK 21 EAST GARFIELD PARK 21 EAST GARFIELD PARK 21 EAST GARFIELD PARK 22 EAST GARFIELD PARK 23 NEAR WEST SIDE | Partially Verified Verified Verified Unverified | 10/22/1998 - 1/6/1999 - 1/6/1999 - 4/6/1970 |
| 16-13-202-002-0000 16-02-329-019-0000 16-02-313-036-0000 17-18-102-051-0000 16-13-103-011-0000 16-13-103-011-0000 16-13-103-011-0000 16-13-103-012-0000 16-13-103-014-0000 16-13-201-016-0000 16-13-201-016-0000 16-13-103-046-0000 16-13-105-001-00000 16-13-105-001-00000 16-13-105-001-00000 16-13-105-001-00000 16-12-427-053-00000 | 2565 W MADISON ST 854 N RIDGEWAY AVE 3035 W LAKE ST 1024 N RIDGEWAY AVE 2120 W MONROE ST 2662 W MONROE ST 2921 W MADISON ST 2915 W MADISON ST 2915 W MADISON ST 2924 W MONROE ST 2909 W MADISON ST 2622 W MONROE ST 2843 W LAKE ST 2957 W MADISON ST 2855 W MADISON ST 2855 W MADISON ST 2007 W LAKE ST 24 N CAMPBELL AVE | Owned by City | C2-2 C1-2 RM-5 M1-2 RS-3 PD 575 RM-5 C1-2 C1-2 RM-5 C1-2 RM-5 C1-2 C1-2 C1-2 C1-2 C1-2 C1-2 C1-2 C1-2 | 27 NEAR WEST SIDE 27 NEAR WEST SIDE 27 NEAR WEST SIDE 27 HUMBOLDT PARK 27 EAST GARFIELD PARK 27 NEAR WEST SIDE 27 HUMBOLDT PARK 27 NEAR WEST SIDE 27 EAST GARFIELD PARK 28 EAST GARFIELD PARK 29 EAST GARFIELD PARK 21 EAST GARFIELD PARK 22 EAST GARFIELD PARK 23 EAST GARFIELD PARK 24 EAST GARFIELD PARK 25 EAST GARFIELD PARK 26 EAST GARFIELD PARK 27 EAST GARFIELD PARK 28 EAST GARFIELD PARK 29 EAST GARFIELD PARK 21 EAST GARFIELD PARK 21 EAST GARFIELD PARK 22 EAST GARFIELD PARK 23 EAST GARFIELD PARK 24 EAST GARFIELD PARK 25 EAST GARFIELD PARK 26 EAST GARFIELD PARK 27 EAST GARFIELD PARK 28 EAST GARFIELD PARK 29 EAST GARFIELD PARK 21 EAST GARFIELD PARK 21 EAST GARFIELD PARK 21 EAST GARFIELD PARK 22 EAST GARFIELD PARK 23 EAST GARFIELD PARK 24 EAST GARFIELD PARK 25 EAST GARFIELD PARK 26 EAST GARFIELD PARK 27 EAST GARFIELD PARK 27 EAST GARFIELD PARK 28 EAST GARFIELD PARK 29 EAST GARFIELD PARK 21 EAST GARFIELD PARK 21 EAST GARFIELD PARK 21 EAST GARFIELD PARK 21 EAST GARFIELD PARK 22 EAST GARFIELD PARK 23 EAST GARFIELD PARK 24 EAST GARFIELD PARK 25 EAST GARFIELD PARK 26 EAST GARFIELD PARK 27 EAST GARFIELD PARK 27 EAST GARFIELD PARK 28 EAST GARFIELD PARK 29 EAST GARFIELD PARK 21 EAST GARFIELD PARK 22 EAST GARFIELD PARK 23 EAST GARFIELD PARK 24 EAST GARFIELD PARK 25 EAST GARFIELD PARK 26 EAST GARFIELD PARK 27 EAST | Partially Verified Verified Verified Unverified | 10/22/1998 - 1/6/1999 - 1/6/1999 - 1/6/1999 - 1/6/1990 - 1/6/1990 - 1/6/1990 - 1/6/1990 - 1/6/1990 - 1/6/1990 - 1/6/1990 - 1/6/1990 - 1/6/1990 - 1/6/1990 - 1/6/1990 - 1/6/1990 - 1/6/1990 - 1/6/1990 - 1/6/1990 - 1/6/1990 - 1/6/1990 - 1/6/1990 - 1/6/1990 - 1/6/1990 - 1/6/1990 - 1/6/1990 - 1/6/1990 - 1/6/1990 - 1/6/1990 - 1/6/1990 - 1/6/1990 - 1/6/1990 - 1/6/1990 - 1/6/1990 - 1/6/1990 - 1/6/1990 - 1/6/1990 - 1/6/1990 - 1/6/1990 - 1/6/1990 - 1/6/1990 - 1/6/1990 - 1/6/1990 - 1/6/1990 - 1/6/1990 - 1/6/1990 - 1/6/1990 - 1/6/1990 - 1/6/1990 - 1/6/1990 - 1/6/1990 - 1/6/1990 - 1/6/1990 - 1/6/1990 - 1/6/1990 - 1/6/1990 - 1/6/1990 - 1/6/1990 - 1/6/1990 - 1/6/1990 - 1/6/1990 - 1/6/1990 - 1/6/1990 - 1/6/1990 - 1/6/1990 - 1/6/1990 - 1/6/1990 - 1/6/1990 - 1/6/1990 - 1/6/1990 - 1/6/1990 - 1/6/1990 - 1/6/1990 - 1/6/1990 - 1/6/1990 - 1/6/1990 - 1/6/1990 - 1/6/1990 - 1/6/1990 - 1/6/1990 - 1/6/1990 - 1/6/1990 - 1/6/1990 - 1/6/1990 - 1/6/1990 - 1/6/1990 - 1/6/1990 - 1/6/1990 - 1/6/1990 - 1/6/1990 - 1/6/1990 - 1/6/1990 - 1/6/1990 - 1/6/1990 - 1/6/1990 - 1/6/1990 - 1/6/1990 - 1/6/1990 - 1/6/1990 - 1/6/1990 - 1/6/1990 - 1/6/1990 - 1/6/1990 - 1/6/1990 - 1/6/1990 - 1/6/1990 - 1/6/1990 - 1/6/1990 - 1/6/1990 - 1/6/1990 - 1/6/1990 - 1/6/1990 - 1/6/1990 - 1/6/1990 - 1/6/1990 - 1/6/1990 - 1/6/1990 - 1/6/1990 - 1/6/1990 - 1/6/1990 - 1/6/1990 - 1/6/1990 - 1/6/1990 - 1/6/1990 - 1/6/1990 - 1/6/1990 - 1/6/1990 - 1/6/1990 - 1/6/1990 - 1/6/1990 - 1/6/1990 - 1/6/1990 - 1/6/1990 - 1/6/1990 - 1/6/1990 - 1/6/1990 - 1/6/1990 - 1/6/1990 - 1/6/1990 - 1/6/1990 - 1/6/1990 - 1/6/1990 - 1/6/1990 - 1/6/1990 - 1/6/1990 - 1/6/1990 - 1/6/1990 - 1/6/1990 - 1/6/1990 - 1/6/1990 - 1/6/1990 - 1/6/1990 - 1/6/1990 - 1/6/1990 - 1/6/1990 - 1/6/1990 - 1/6/1990 - 1/6/1990 - 1/6/1990 - 1/6/1990 - 1/6/1990 - 1/6/1990 - 1/6/1990 - 1/6/1990 - 1/6/1990 - 1/6/1990 - 1/6/1990 - 1/6/1990 - 1/6/1990 - 1/6/1990 - 1/6/1990 - 1/6/1990 - 1/6/1990 - 1/6/1990 - 1/6/1990 - 1/6/1990 - 1/6/1990 - 1/6/1990 - 1/6/1990 - 1/6/1990 - 1/6/1990 - 1/6/1990 - 1/6/1990 - 1/6/1990 - 1/6/1990 - 1/6/1990 |
| 16-13-202-002-0000 16-02-329-019-0000 16-12-320-006-0000 16-02-313-036-0000 17-18-102-051-0000 16-13-103-011-0000 16-13-103-011-0000 16-13-103-011-0000 16-13-201-015-0000 16-13-201-015-0000 16-13-201-015-0000 16-13-103-014-0000 16-13-103-014-0000 16-13-103-010-0000 16-13-103-046-0000 16-13-103-046-0000 16-13-103-046-0000 16-13-103-040-0000 16-13-103-040-0000 16-13-103-040-0000 16-13-103-040-0000 16-13-103-040-0000 16-13-103-040-0000 16-13-103-040-0000 | 2565 W MADISON ST 854 N RIDGEWAY AVE 3035 W LAKE ST 1024 N RIDGEWAY AVE 2120 W MONROE ST 2662 W MONROE ST 2921 W MADISON ST 2915 W MADISON ST 2915 W MADISON ST 2952 W MONROE ST 2909 W MADISON ST 2624 W MONROE ST 2909 W MADISON ST 2622 W MONROE ST 2843 W LAKE ST 2957 W MADISON ST 2007 W LAKE ST 2007 W LAKE ST 24 N CAMPBELL AVE 2645 W WILCOX ST 214 N ALBANY AVE | Owned by City | C2-2 C1-2 RM-5 M1-2 RS-3 PD 575 RM-5 C1-2 C1-2 RM-5 C1-2 C1-2 C1-2 C1-2 C1-2 C1-2 C1-2 RM-1 M1-1 M1-1 M1-1 M1-1 RT-1 M1-1 RT-1 RT-1 RT-1 RT-1 RT-1 RT-1 RT-1 R | 27 NEAR WEST SIDE 27 NEAR WEST SIDE 27 NEAR WEST SIDE 27 HAMBOLDT PARK 27 EAST GARFIELD PARK 27 EAST GARFIELD PARK 27 NEAR WEST SIDE 27 EAST GARFIELD PARK 27 NEAR WEST SIDE 27 NEAR WEST SIDE 27 NEAR WEST SIDE 27 EAST GARFIELD PARK | Partially Verified Verified Verified Unverified | 10/22/1998 - 1/6/1999 - 1/6/1999 - 1/6/1999 - 1/6/1990 - 1/6/1990 - 1/6/1990 - 1/6/1990 - 1/6/1990 - 1/6/1990 - 1/6/1990 - 1/6/1990 - 1/6/1990 - 1/6/1990 - 1/6/1990 - 1/6/1990 - 1/6/1990 - 1/6/1990 - 1/6/1990 - 1/6/1990 - 1/6/1990 - 1/6/1990 - 1/6/1990 - 1/6/1990 - 1/6/1990 - 1/6/1990 - 1/6/1990 - 1/6/1990 - 1/6/1990 - 1/6/1990 - 1/6/1990 - 1/6/1990 - 1/6/1990 - 1/6/1990 - 1/6/1990 - 1/6/1990 - 1/6/1990 - 1/6/1990 - 1/6/1990 - 1/6/1990 - 1/6/1990 - 1/6/1990 - 1/6/1990 - 1/6/1990 - 1/6/1990 - 1/6/1990 - 1/6/1990 - 1/6/1990 - 1/6/1990 - 1/6/1990 - 1/6/1990 - 1/6/1990 - 1/6/1990 - 1/6/1990 - 1/6/1990 - 1/6/1990 - 1/6/1990 - 1/6/1990 - 1/6/1990 - 1/6/1990 - 1/6/1990 - 1/6/1990 - 1/6/1990 - 1/6/1990 - 1/6/1990 - 1/6/1990 - 1/6/1990 - 1/6/1990 - 1/6/1990 - 1/6/1990 - 1/6/1990 - 1/6/1990 - 1/6/1990 - 1/6/1990 - 1/6/1990 - 1/6/1990 - 1/6/1990 - 1/6/1990 - 1/6/1990 - 1/6/1990 - 1/6/1990 - 1/6/1990 - 1/6/1990 - 1/6/1990 - 1/6/1990 - 1/6/1990 - 1/6/1990 - 1/6/1990 - 1/6/1990 - 1/6/1990 - 1/6/1990 - 1/6/1990 - 1/6/1990 - 1/6/1990 - 1/6/1990 - 1/6/1990 - 1/6/1990 - 1/6/1990 - 1/6/1990 - 1/6/1990 - 1/6/1990 - 1/6/1990 - 1/6/1990 - 1/6/1990 - 1/6/1990 - 1/6/1990 - 1/6/1990 - 1/6/1990 - 1/6/1990 - 1/6/1990 - 1/6/1990 - 1/6/1990 - 1/6/1990 - 1/6/1990 - 1/6/1990 - 1/6/1990 - 1/6/1990 - 1/6/1990 - 1/6/1990 - 1/6/1990 - 1/6/1990 - 1/6/1990 - 1/6/1990 - 1/6/1990 - 1/6/1990 - 1/6/1990 - 1/6/1990 - 1/6/1990 - 1/6/1990 - 1/6/1990 - 1/6/1990 - 1/6/1990 - 1/6/1990 - 1/6/1990 - 1/6/1990 - 1/6/1990 - 1/6/1990 - 1/6/1990 - 1/6/1990 - 1/6/1990 - 1/6/1990 - 1/6/1990 - 1/6/1990 - 1/6/1990 - 1/6/1990 - 1/6/1990 - 1/6/1990 - 1/6/1990 - 1/6/1990 - 1/6/1990 - 1/6/1990 - 1/6/1990 - 1/6/1990 - 1/6/1990 - 1/6/1990 - 1/6/1990 - 1/6/1990 - 1/6/1990 - 1/6/1990 - 1/6/1990 - 1/6/1990 - 1/6/1990 - 1/6/1990 - 1/6/1990 - 1/6/1990 - 1/6/1990 - 1/6/1990 - 1/6/1990 - 1/6/1990 - 1/6/1990 - 1/6/1990 - 1/6/1990 - 1/6/1990 - 1/6/1990 - 1/6/1990 - 1/6/1990 - 1/6/1990 - 1/6/1990 - 1/6/1990 - 1/6/1990 - 1/6/1990 - 1/6/1990 - 1/6/1990 - 1/6/1990 - 1/6/1990 - 1/6/1990 |
| 16-13-202-002-0000 16-02-329-019-0000 16-02-313-036-0000 17-18-102-051-0000 16-13-103-011-0000 16-13-103-011-0000 16-13-103-011-0000 16-13-103-012-0000 16-13-103-012-0000 16-13-201-015-0000 16-13-201-016-0000 16-13-103-046-0000 16-13-105-001-00000 16-13-105-001-00000 16-13-105-001-00000 16-13-105-001-00000 16-13-105-001-00000 16-13-203-00000000000000000000000000000000 | 2565 W MADISON ST 854 N RIDGEWAY AVE 3035 W LAKE ST 1024 N RIDGEWAY AVE 2120 W MONROE ST 2662 W MONROE ST 2921 W MADISON ST 2915 W MADISON ST 2915 W MADISON ST 2924 W MONROE ST 2939 W MADISON ST 2622 W MONROE ST 2843 W LAKE ST 2957 W MADISON ST 2855 W MADISON ST 2855 W MADISON ST 2855 W MADISON ST 2007 W LAKE ST 24 N CAMPBELL AVE 2645 W WILCOX ST 214 N ALBANY AVE 2739 W GLADYS AVE | Owned by City | C2-2 C1-2 RM-5 M1-2 RS-3 PD 575 RM-5 C1-2 C1-2 RM-5 C1-2 C1-2 C1-2 C1-2 C1-2 C1-2 C1-2 C1-2 | 27 NEAR WEST SIDE 27 NEAR WEST SIDE 27 NEAR WEST SIDE 27 HUMBOLDT PARK 27 EAST GARFIELD PARK 27 HUMBOLDT PARK 27 NEAR WEST SIDE 28 FAST GARFIELD PARK 27 NEAR WEST SIDE 28 FAST GARFIELD PARK 27 EAST GARFIELD PARK 27 NEAR WEST SIDE 27 NEAR WEST SIDE 27 EAST GARFIELD PARK 28 FAST GARFIELD PARK 27 EAST GARFIELD PARK 28 FAST GARFIELD PARK 29 EAST GARFIELD PARK 21 EAST GARFIELD PARK | Partially Verified Verified Verified Unverified | 10/22/1998 - 1/6/1999 - 1/6/1999 - 1/6/1999 - 1/6/1990 - 1/6/1990 - 1/6/1990 - 1/6/1990 - 1/6/1990 - 1/6/1990 - 1/6/1990 - 1/6/1990 - 1/6/1990 - 1/6/1990 - 1/6/1990 - 1/6/1990 - 1/6/1990 - 1/6/1990 - 1/6/1990 - 1/6/1990 - 1/6/1990 - 1/6/1990 - 1/6/1990 - 1/6/1990 - 1/6/1990 - 1/6/1990 - 1/6/1990 - 1/6/1990 - 1/6/1990 - 1/6/1990 - 1/6/1990 - 1/6/1990 - 1/6/1990 - 1/6/1990 - 1/6/1990 - 1/6/1990 - 1/6/1990 - 1/6/1990 - 1/6/1990 - 1/6/1990 - 1/6/1990 - 1/6/1990 - 1/6/1990 - 1/6/1990 - 1/6/1990 - 1/6/1990 - 1/6/1990 - 1/6/1990 - 1/6/1990 - 1/6/1990 - 1/6/1990 - 1/6/1990 - 1/6/1990 - 1/6/1990 - 1/6/1990 - 1/6/1990 - 1/6/1990 - 1/6/1990 - 1/6/1990 - 1/6/1990 - 1/6/1990 - 1/6/1990 - 1/6/1990 - 1/6/1990 - 1/6/1990 - 1/6/1990 - 1/6/1990 - 1/6/1990 - 1/6/1990 - 1/6/1990 - 1/6/1990 - 1/6/1990 - 1/6/1990 - 1/6/1990 - 1/6/1990 - 1/6/1990 - 1/6/1990 - 1/6/1990 - 1/6/1990 - 1/6/1990 - 1/6/1990 - 1/6/1990 - 1/6/1990 - 1/6/1990 - 1/6/1990 - 1/6/1990 - 1/6/1990 - 1/6/1990 - 1/6/1990 - 1/6/1990 - 1/6/1990 - 1/6/1990 - 1/6/1990 - 1/6/1990 - 1/6/1990 - 1/6/1990 - 1/6/1990 - 1/6/1990 - 1/6/1990 - 1/6/1990 - 1/6/1990 - 1/6/1990 - 1/6/1990 - 1/6/1990 - 1/6/1990 - 1/6/1990 - 1/6/1990 - 1/6/1990 - 1/6/1990 - 1/6/1990 - 1/6/1990 - 1/6/1990 - 1/6/1990 - 1/6/1990 - 1/6/1990 - 1/6/1990 - 1/6/1990 - 1/6/1990 - 1/6/1990 - 1/6/1990 - 1/6/1990 - 1/6/1990 - 1/6/1990 - 1/6/1990 - 1/6/1990 - 1/6/1990 - 1/6/1990 - 1/6/1990 - 1/6/1990 - 1/6/1990 - 1/6/1990 - 1/6/1990 - 1/6/1990 - 1/6/1990 - 1/6/1990 - 1/6/1990 - 1/6/1990 - 1/6/1990 - 1/6/1990 - 1/6/1990 - 1/6/1990 - 1/6/1990 - 1/6/1990 - 1/6/1990 - 1/6/1990 - 1/6/1990 - 1/6/1990 - 1/6/1990 - 1/6/1990 - 1/6/1990 - 1/6/1990 - 1/6/1990 - 1/6/1990 - 1/6/1990 - 1/6/1990 - 1/6/1990 - 1/6/1990 - 1/6/1990 - 1/6/1990 - 1/6/1990 - 1/6/1990 - 1/6/1990 - 1/6/1990 - 1/6/1990 - 1/6/1990 - 1/6/1990 - 1/6/1990 - 1/6/1990 - 1/6/1990 - 1/6/1990 - 1/6/1990 - 1/6/1990 - 1/6/1990 - 1/6/1990 - 1/6/1990 - 1/6/1990 - 1/6/1990 - 1/6/1990 - 1/6/1990 - 1/6/1990 - 1/6/1990 - 1/6/1990 - 1/6/1990 - 1/6/1990 - 1/6/1990 - 1/6/1990 |
| 16-13-202-002-0000 16-02-329-019-0000 16-02-329-019-0000 16-02-313-036-0000 17-18-102-051-0000 16-13-103-011-0000 16-13-103-011-0000 16-13-103-012-0000 16-13-103-014-0000 16-13-103-014-0000 16-13-202-006-0000 16-13-103-046-0000 16-12-322-006-0000 16-13-103-046-0000 16-12-322-006-0000 16-12-322-006-0000 16-12-3232-006-0000 16-12-3232-006-0000 16-12-312-007-0000 16-13-3103-006-0000 16-13-3103-006-0000 16-13-3103-006-0000 16-13-3103-006-0000 | 2565 W MADISON ST 854 N RIDGEWAY AVE 3035 W LAKE ST 1024 N RIDGEWAY AVE 2120 W MONROE ST 2662 W MONROE ST 2921 W MADISON ST 2921 W MADISON ST 2624 W MONROE ST 2624 W MONROE ST 2622 W MONROE ST 2622 W MONROE ST 2843 W LAKE ST 2857 W MADISON ST 2624 W MONROE ST 2843 W LAKE ST 2957 W MADISON ST 2645 W WILCOX ST 24 N CAMPBELL AVE 2645 W WILCOX ST 214 N ALBANY AVE 2739 W GLADYS AVE 2936 W MADISON ST | Owned by City | C2-2 C1-2 RM-5 M1-2 RS-3 PD 575 RM-5 C1-2 C1-2 RM-5 C1-2 C1-2 C1-2 C1-2 C1-2 M1-1 M1-2 RT-4 RT-4 | 27 NEAR WEST SIDE 27 NEAR WEST SIDE 27 NEAR WEST SIDE 27 NEAR WEST SIDE 27 HUMBOLDT PARK 27 EAST GARRIELD PARK 27 EAST GARRIELD PARK 27 NEAR WEST SIDE 27 EAST GARRIELD PARK 27 EAST GARRIELD PARK 27 EAST GARRIELD PARK 27 EAST GARRIELD PARK 28 EAST GARRIELD PARK 29 EAST GARRIELD PARK 20 EAST GARRIELD PARK 21 EAST GARRIELD PARK 22 EAST GARRIELD PARK 23 EAST GARRIELD PARK 24 EAST GARRIELD PARK 25 EAST GARRIELD PARK 26 EAST GARRIELD PARK 27 EAST GARRIELD PARK 28 EAST GARRIELD PARK 29 EAST GARRIELD PARK 21 EAST GARRIELD PARK 22 EAST GARRIELD PARK 23 EAST GARRIELD PARK 24 EAST GARRIELD PARK 25 EAST GARRIELD PARK 26 EAST GARRIELD PARK 27 EAST GARRIELD PARK 27 EAST GARRIELD PARK 28 EAST GARRIELD PARK 29 EAST GARRIELD PARK 21 EAST GARRIELD PARK 21 EAST GARRIELD PARK 21 EAST GARRIELD PARK 22 EAST GARRIELD PARK 23 EAST GARRIELD PARK 24 EAST GARRIELD PARK 25 EAST GARRIELD PARK 26 EAST GARRIELD PARK 27 EAST GARRIELD PARK 28 EAST GARRIELD PARK 29 EAST GARRIELD PARK 21 EAST GARRIELD PARK 21 EAST GARRIELD PARK 21 EAST GARRIELD PARK 21 EAST GARRIELD PARK 22 EAST GARRIELD PARK 23 EAST GARRIELD PARK 24 EAST GARRIELD PARK 25 EAST GARRIELD PARK 26 EAST GARRIELD PARK 27 EAST GARRIELD PARK 28 EAST GARRIELD PARK 29 EAST GARRIELD PARK 21 EAST GARRIELD PARK | Partially Verified Partially Verified Verified Unverified Verified Unverified Verified Unverified | 10/22/1998 - 1/6/1999 - 1/6/1999 - 1/6/1999 - 1/6/1990 - 1/6/1990 - 1/6/1990 - 1/6/1990 - 1/6/1990 - 1/6/1990 - 1/6/1990 - 1/6/1990 - 1/6/1990 - 1/6/1990 - 1/6/1990 - 1/6/1990 - 1/6/1990 - 1/6/1990 - 1/6/1990 - 1/6/1990 - 1/6/1990 - 1/6/1990 - 1/6/1990 - 1/6/1990 - 1/6/1990 - 1/6/1990 - 1/6/1990 - 1/6/1990 - 1/6/1990 - 1/6/1990 - 1/6/1990 - 1/6/1990 - 1/6/1990 - 1/6/1990 - 1/6/1990 - 1/6/1990 - 1/6/1990 - 1/6/1990 - 1/6/1990 - 1/6/1990 - 1/6/1990 - 1/6/1990 - 1/6/1990 - 1/6/1990 - 1/6/1990 - 1/6/1990 - 1/6/1990 - 1/6/1990 - 1/6/1990 - 1/6/1990 - 1/6/1990 - 1/6/1990 - 1/6/1990 - 1/6/1990 - 1/6/1990 - 1/6/1990 - 1/6/1990 - 1/6/1990 - 1/6/1990 - 1/6/1990 - 1/6/1990 - 1/6/1990 - 1/6/1990 - 1/6/1990 - 1/6/1990 - 1/6/1990 - 1/6/1990 - 1/6/1990 - 1/6/1990 - 1/6/1990 - 1/6/1990 - 1/6/1990 - 1/6/1990 - 1/6/1990 - 1/6/1990 - 1/6/1990 - 1/6/1990 - 1/6/1990 - 1/6/1990 - 1/6/1990 - 1/6/1990 - 1/6/1990 - 1/6/1990 - 1/6/1990 - 1/6/1990 - 1/6/1990 - 1/6/1990 - 1/6/1990 - 1/6/1990 - 1/6/1990 - 1/6/1990 - 1/6/1990 - 1/6/1990 - 1/6/1990 - 1/6/1990 - 1/6/1990 - 1/6/1990 - 1/6/1990 - 1/6/1990 - 1/6/1990 - 1/6/1990 - 1/6/1990 - 1/6/1990 - 1/6/1990 - 1/6/1990 - 1/6/1990 - 1/6/1990 - 1/6/1990 - 1/6/1990 - 1/6/1990 - 1/6/1990 - 1/6/1990 - 1/6/1990 - 1/6/1990 - 1/6/1990 - 1/6/1990 - 1/6/1990 - 1/6/1990 - 1/6/1990 - 1/6/1990 - 1/6/1990 - 1/6/1990 - 1/6/1990 - 1/6/1990 - 1/6/1990 - 1/6/1990 - 1/6/1990 - 1/6/1990 - 1/6/1990 - 1/6/1990 - 1/6/1990 - 1/6/1990 - 1/6/1990 - 1/6/1990 - 1/6/1990 - 1/6/1990 - 1/6/1990 - 1/6/1990 - 1/6/1990 - 1/6/1990 - 1/6/1990 - 1/6/1990 - 1/6/1990 - 1/6/1990 - 1/6/1990 - 1/6/1990 - 1/6/1990 - 1/6/1990 - 1/6/1990 - 1/6/1990 - 1/6/1990 - 1/6/1990 - 1/6/1990 - 1/6/1990 - 1/6/1990 - 1/6/1990 - 1/6/1990 - 1/6/1990 - 1/6/1990 - 1/6/1990 - 1/6/1990 - 1/6/1990 - 1/6/1990 - 1/6/1990 - 1/6/1990 - 1/6/1990 - 1/6/1990 - 1/6/1990 - 1/6/1990 - 1/6/1990 - 1/6/1990 - 1/6/1990 - 1/6/1990 - 1/6/1990 - 1/6/1990 - 1/6/1990 - 1/6/1990 - 1/6/1990 - 1/6/1990 - 1/6/1990 - 1/6/1990 - 1/6/1990 - 1/6/1990 - 1/6/1990 - 1/6/1990 - 1/6/1990 |
| 16-13-202-002-0000 16-02-329-019-0000 16-12-320-006-0000 16-02-313-036-0000 17-18-102-051-0000 16-13-103-011-0000 16-13-103-011-0000 16-13-103-011-0000 16-13-103-011-0000 16-13-201-015-0000 16-13-201-015-0000 16-13-103-014-0000 16-13-103-014-0000 16-13-103-014-0000 16-13-103-046-0000 16-13-103-046-0000 16-13-103-046-0000 16-13-103-040-0000 16-13-23-09-007-0000 16-13-23-000-0000 16-13-23-006-0000 16-13-23-006-0000 16-12-107-012-0000 | 2565 W MADISON ST 854 N RIDGEWAY AVE 3035 W LAKE ST 1024 N RIDGEWAY AVE 2120 W MONROE ST 2662 W MONROE ST 2921 W MADISON ST 2915 W MADISON ST 2915 W MADISON ST 2915 W MADISON ST 2624 W MONROE ST 2909 W MADISON ST 2624 W MONROE ST 2843 W LAKE ST 2957 W MADISON ST 2007 W LAKE ST 24 N CAMPBELL AVE 2645 W WILCOX ST 214 N ALBANY AVE 2739 W GLADYS AVE 2936 W MADISON ST 519 N TROY ST | Owned by City | C2-2 C1-2 RM-5 M1-2 RS-3 PD 575 RM-5 C1-2 C1-2 RM-5 C1-2 C1-2 C1-2 C1-2 C1-2 C1-2 M1-1 RT-4 RT-4 RT-4 C1-2 RT-4 RT-4 RT-4 RT-4 RT-4 C1-2 RS-3 | 27 NEAR WEST SIDE 27 NEAR WEST SIDE 27 NEAR WEST SIDE 27 HEAR WEST SIDE 27 HUMBOLDT PARK 27 EAST GARFIELD PARK 27 NEAR WEST SIDE 27 HUMBOLDT PARK 27 NEAR WEST SIDE 27 EAST GARFIELD PARK 28 EAST GARFIELD PARK 29 EAST GARFIELD PARK 21 EAST GARFIELD PARK 22 EAST GARFIELD PARK 23 EAST GARFIELD PARK 24 EAST GARFIELD PARK 25 EAST GARFIELD PARK 26 EAST GARFIELD PARK 27 EAST GARFIELD PARK 28 EAST GARFIELD PARK 29 EAST GARFIELD PARK 21 EAST GARFIELD PARK 21 EAST GARFIELD PARK 21 EAST GARFIELD PARK 21 EAST GARFIELD PARK 22 EAST GARFIELD PARK 23 EAST GARFIELD PARK 24 EAST GARFIELD PARK 25 EAST GARFIELD PARK 26 EAST GARFIELD PARK 27 EAST GARFIELD PARK 28 EAST GARFIELD PARK 29 EAST GARFIELD PARK 21 EAST GARFIELD PARK 22 EAST GARFIELD PARK 23 EAST GARFIELD PARK 24 EAST GARFIELD PARK 25 EAST GARFIELD PARK 26 EAST GARFIELD PARK 27 EAST GARFIELD PARK 28 EAST GARFIELD PARK 29 EAST GARFIELD PARK 21 EAST GARF | Partially Verified Verified Verified Unverified | 10/22/1998 - 1/6/1999 - 1/6/1999 - 1/6/1999 - 1/6/1990 - 1/6/1990 - 1/6/1990 - 1/6/1990 - 1/6/1990 - 1/6/1990 - 1/6/1990 - 1/6/1990 - 1/6/1990 - 1/6/1990 - 1/6/1990 - 1/6/1990 - 1/6/1990 - 1/6/1990 - 1/6/1990 - 1/6/1990 - 1/6/1990 - 1/6/1990 - 1/6/1990 - 1/6/1990 - 1/6/1990 - 1/6/1990 - 1/6/1990 - 1/6/1990 - 1/6/1990 - 1/6/1990 - 1/6/1990 - 1/6/1990 - 1/6/1990 - 1/6/1990 - 1/6/1990 - 1/6/1990 - 1/6/1990 - 1/6/1990 - 1/6/1990 - 1/6/1990 - 1/6/1990 - 1/6/1990 - 1/6/1990 - 1/6/1990 - 1/6/1990 - 1/6/1990 - 1/6/1990 - 1/6/1990 - 1/6/1990 - 1/6/1990 - 1/6/1990 - 1/6/1990 - 1/6/1990 - 1/6/1990 - 1/6/1990 - 1/6/1990 - 1/6/1990 - 1/6/1990 - 1/6/1990 - 1/6/1990 - 1/6/1990 - 1/6/1990 - 1/6/1990 - 1/6/1990 - 1/6/1990 - 1/6/1990 - 1/6/1990 - 1/6/1990 - 1/6/1990 - 1/6/1990 - 1/6/1990 - 1/6/1990 - 1/6/1990 - 1/6/1990 - 1/6/1990 - 1/6/1990 - 1/6/1990 - 1/6/1990 - 1/6/1990 - 1/6/1990 - 1/6/1990 - 1/6/1990 - 1/6/1990 - 1/6/1990 - 1/6/1990 - 1/6/1990 - 1/6/1990 - 1/6/1990 - 1/6/1990 - 1/6/1990 - 1/6/1990 - 1/6/1990 - 1/6/1990 - 1/6/1990 - 1/6/1990 - 1/6/1990 - 1/6/1990 - 1/6/1990 - 1/6/1990 - 1/6/1990 - 1/6/1990 - 1/6/1990 - 1/6/1990 - 1/6/1990 - 1/6/1990 - 1/6/1990 - 1/6/1990 - 1/6/1990 - 1/6/1990 - 1/6/1990 - 1/6/1990 - 1/6/1990 - 1/6/1990 - 1/6/1990 - 1/6/1990 - 1/6/1990 - 1/6/1990 - 1/6/1990 - 1/6/1990 - 1/6/1990 - 1/6/1990 - 1/6/1990 - 1/6/1990 - 1/6/1990 - 1/6/1990 - 1/6/1990 - 1/6/1990 - 1/6/1990 - 1/6/1990 - 1/6/1990 - 1/6/1990 - 1/6/1990 - 1/6/1990 - 1/6/1990 - 1/6/1990 - 1/6/1990 - 1/6/1990 - 1/6/1990 - 1/6/1990 - 1/6/1990 - 1/6/1990 - 1/6/1990 - 1/6/1990 - 1/6/1990 - 1/6/1990 - 1/6/1990 - 1/6/1990 - 1/6/1990 - 1/6/1990 - 1/6/1990 - 1/6/1990 - 1/6/1990 - 1/6/1990 - 1/6/1990 - 1/6/1990 - 1/6/1990 - 1/6/1990 - 1/6/1990 - 1/6/1990 - 1/6/1990 - 1/6/1990 - 1/6/1990 - 1/6/1990 - 1/6/1990 - 1/6/1990 - 1/6/1990 - 1/6/1990 - 1/6/1990 - 1/6/1990 - 1/6/1990 - 1/6/1990 - 1/6/1990 - 1/6/1990 - 1/6/1990 - 1/6/1990 - 1/6/1990 - 1/6/1990 - 1/6/1990 - 1/6/1990 - 1/6/1990 - 1/6/1990 - 1/6/1990 - 1/6/1990 - 1/6/1990 - 1/6/1990 - 1/6/1990 |
| 16-13-202-002-0000 16-02-329-019-0000 16-02-313-036-0000 17-18-102-051-0000 16-13-103-011-0000 16-13-103-011-0000 16-13-103-011-0000 16-13-103-012-0000 16-13-103-014-0000 16-13-201-015-0000 16-13-201-016-0000 16-13-105-001-0000 16-13-105-001-0000 16-13-105-001-0000 16-13-105-001-0000 16-13-105-001-0000 16-12-320-00000 16-12-320-00000 16-12-330-034-0000 16-12-330-034-0000 16-12-113-019-0000 16-11-113-019-0000 | 2565 W MADISON ST 854 N RIDGEWAY AVE 3035 W LAKE ST 1024 N RIDGEWAY AVE 2120 W MONROE ST 2662 W MONROE ST 2951 W MADISON ST 2915 W MADISON ST 2915 W MADISON ST 29624 W MONROE ST 2999 W MADISON ST 2622 W MONROE ST 2999 W MADISON ST 2622 W MONROE ST 2843 W LAKE ST 2957 W MADISON ST 2007 W LAKE ST 24 N CAMPBELL AVE 2645 W WILCOX ST 214 N ALBANY AVE 2739 W GLADYS AVE 2936 W MADISON ST 199 N TROY ST 191 N TROY ST 1627 N AVERS AVE | Owned by City | C2-2 C1-2 RM-5 M1-2 RS-3 PD 575 RM-5 C1-2 C1-2 RM-5 C1-2 C1-2 C1-2 C1-2 C1-2 C1-2 C1-2 C1-2 | 27 NEAR WEST SIDE 27 NEAR WEST SIDE 27 NEAR WEST SIDE 27 HUMBOLDT PARK 27 EAST GARFIELD PARK 27 HUMBOLDT PARK 27 NEAR WEST SIDE 28 FAST GARFIELD PARK 27 NEAR WEST SIDE 28 FAST GARFIELD PARK 27 EAST GARFIELD PARK 28 FAST GARFIELD PARK 29 FAST GARFIELD PARK 21 EAST GARFIELD PARK 22 FAST GARFIELD PARK 23 FAST GARFIELD PARK 24 FAST GARFIELD PARK 25 FAST GARFIELD PARK 26 FAST GARFIELD PARK 27 EAST GARFIELD PARK 27 EAST GARFIELD PARK 28 FAST GARFIELD PARK 28 FAST GARFIELD PARK 29 FAST GARFIELD PARK 21 FAST GARFIELD PARK 21 FAST GARFIELD PARK 22 FAST GARFIELD PARK 23 FAST GARFIELD PARK 24 FAST GARFIELD PARK 26 FAST GARFIELD PARK 27 FAST GARFIELD PARK 27 FAST GARFIELD PARK 27 HUMBOLDT PARK 27 HUMBOLDT PARK | Partially Verified Verified Verified Verified Unverified Verified Unverified Verified Unverified | 10/22/1998 - 1/6/1999 - 1/6/1999 - 1/6/1999 - 1/6/1990 - 1/6/1990 - 1/6/1990 - 1/6/1990 - 1/6/1990 - 1/6/1990 - 1/6/1990 - 1/6/1990 - 1/6/1990 - 1/6/1990 - 1/6/1990 - 1/6/1990 - 1/6/1990 - 1/6/1990 - 1/6/1990 - 1/6/1990 - 1/6/1990 - 1/6/1990 - 1/6/1990 - 1/6/1990 - 1/6/1990 - 1/6/1990 - 1/6/1990 - 1/6/1990 - 1/6/1990 - 1/6/1990 - 1/6/1990 - 1/6/1990 - 1/6/1990 - 1/6/1990 - 1/6/1990 - 1/6/1990 - 1/6/1990 - 1/6/1990 - 1/6/1990 - 1/6/1990 - 1/6/1990 - 1/6/1990 - 1/6/1990 - 1/6/1990 - 1/6/1990 - 1/6/1990 - 1/6/1990 - 1/6/1990 - 1/6/1990 - 1/6/1990 - 1/6/1990 - 1/6/1990 - 1/6/1990 - 1/6/1990 - 1/6/1990 - 1/6/1990 - 1/6/1990 - 1/6/1990 - 1/6/1990 - 1/6/1990 - 1/6/1990 - 1/6/1990 - 1/6/1990 - 1/6/1990 - 1/6/1990 - 1/6/1990 - 1/6/1990 - 1/6/1990 - 1/6/1990 - 1/6/1990 - 1/6/1990 - 1/6/1990 - 1/6/1990 - 1/6/1990 - 1/6/1990 - 1/6/1990 - 1/6/1990 - 1/6/1990 - 1/6/1990 - 1/6/1990 - 1/6/1990 - 1/6/1990 - 1/6/1990 - 1/6/1990 - 1/6/1990 - 1/6/1990 - 1/6/1990 - 1/6/1990 - 1/6/1990 - 1/6/1990 - 1/6/1990 - 1/6/1990 - 1/6/1990 - 1/6/1990 - 1/6/1990 - 1/6/1990 - 1/6/1990 - 1/6/1990 - 1/6/1990 - 1/6/1990 - 1/6/1990 - 1/6/1990 - 1/6/1990 - 1/6/1990 - 1/6/1990 - 1/6/1990 - 1/6/1990 - 1/6/1990 - 1/6/1990 - 1/6/1990 - 1/6/1990 - 1/6/1990 - 1/6/1990 - 1/6/1990 - 1/6/1990 - 1/6/1990 - 1/6/1990 - 1/6/1990 - 1/6/1990 - 1/6/1990 - 1/6/1990 - 1/6/1990 - 1/6/1990 - 1/6/1990 - 1/6/1990 - 1/6/1990 - 1/6/1990 - 1/6/1990 - 1/6/1990 - 1/6/1990 - 1/6/1990 - 1/6/1990 - 1/6/1990 - 1/6/1990 - 1/6/1990 - 1/6/1990 - 1/6/1990 - 1/6/1990 - 1/6/1990 - 1/6/1990 - 1/6/1990 - 1/6/1990 - 1/6/1990 - 1/6/1990 - 1/6/1990 - 1/6/1990 - 1/6/1990 - 1/6/1990 - 1/6/1990 - 1/6/1990 - 1/6/1990 - 1/6/1990 - 1/6/1990 - 1/6/1990 - 1/6/1990 - 1/6/1990 - 1/6/1990 - 1/6/1990 - 1/6/1990 - 1/6/1990 - 1/6/1990 - 1/6/1990 - 1/6/1990 - 1/6/1990 - 1/6/1990 - 1/6/1990 - 1/6/1990 - 1/6/1990 - 1/6/1990 - 1/6/1990 - 1/6/1990 - 1/6/1990 - 1/6/1990 - 1/6/1990 - 1/6/1990 - 1/6/1990 - 1/6/1990 - 1/6/1990 - 1/6/1990 - 1/6/1990 - 1/6/1990 - 1/6/1990 - 1/6/1990 - 1/6/1990 - 1/6/1990 - 1/6/1990 |
| 16-13-202-002-0000 16-02-329-019-0000 16-02-329-019-0000 16-02-313-036-0000 17-18-102-051-0000 16-13-103-011-0000 16-13-103-011-0000 16-13-103-012-0000 16-13-103-014-0000 16-13-103-014-0000 16-13-103-046-0000 16-13-103-046-0000 16-13-103-046-0000 16-13-103-046-0000 16-13-103-046-0000 16-13-103-046-0000 16-13-103-046-0000 16-13-103-046-0000 16-13-103-046-0000 16-13-103-046-0000 16-13-103-046-0000 16-13-103-046-0000 16-13-103-046-0000 16-13-103-046-0000 16-11-113-019-0000 16-11-113-019-0000 16-11-113-019-0000 | 2565 W MADISON ST 854 N RIDGEWAY AVE 3035 W LAKE ST 1024 N RIDGEWAY AVE 2120 W MONROE ST 2662 W MONROE ST 2921 W MADISON ST 2921 W MADISON ST 2624 W MONROE ST 2624 W MONROE ST 2629 W MADISON ST 2622 W MONROE ST 2843 W LAKE ST 2957 W MADISON ST 2622 W MONROE ST 2057 W MADISON ST 2070 W LAKE ST 24 N CAMPBELL AVE 24 N CAMPBELL AVE 24 N CAMPBELL AVE 24 N ALBANY AVE 2739 W GLADYS AVE 2936 W MADISON ST 519 N TROY ST 527 N AVERS AVE 2551 W LAKE ST | Owned by City | C2-2 C1-2 RM-5 M1-2 RS-3 PD 575 RM-5 C1-2 C1-2 RM-5 C1-2 C1-2 C1-2 C1-2 C1-2 M1-1 M1-2 RT-4 RT-4 RT-4 RT-4 RT-4 RT-4 RT-4 RT-4 | 27 NEAR WEST SIDE 27 NEAR WEST SIDE 27 NEAR WEST SIDE 27 NEAR WEST SIDE 27 HUMBOLDT PARK 27 EAST GARRIELD PARK 27 HUMBOLDT PARK 27 NEAR WEST SIDE 27 EAST GARRIELD PARK 27 EAST GARRIELD PARK 27 EAST GARRIELD PARK 27 EAST GARRIELD PARK 28 EAST GARRIELD PARK 29 EAST GARRIELD PARK 20 EAST GARRIELD PARK 21 EAST GARRIELD PARK 22 EAST GARRIELD PARK 23 EAST GARRIELD PARK 24 EAST GARRIELD PARK 26 EAST GARRIELD PARK 27 EAST GARRIELD PARK 28 EAST GARRIELD PARK 29 NEAR WEST SIDE 21 EAST GARRIELD PARK 22 EAST GARRIELD PARK 23 EAST GARRIELD PARK 24 EAST GARRIELD PARK 25 EAST GARRIELD PARK 26 EAST GARRIELD PARK 27 EAST GARRIELD PARK 28 EAST GARRIELD PARK 29 EAST GARRIELD PARK 21 EAST GARRIELD PARK 27 HUMBOLDT PARK 28 HUMBOLDT PARK 27 HUMBOLDT PARK 28 HUMBOLDT PARK 27 NEAR WEST SIDE | Partially Verified Partially Verified Verified Unverified Verified Unverified Verified Unverified | 10/22/1998 - 1/6/1999 - 1/6/1999 - 1/6/1999 - 1/6/1990 - 1/6/1990 - 1/6/1990 - 1/6/1990 - 1/6/1990 - 1/6/1990 - 1/6/1990 - 1/6/1990 - 1/6/1990 - 1/6/1990 - 1/6/1990 - 1/6/1990 - 1/6/1990 - 1/6/1990 - 1/6/1990 - 1/6/1990 - 1/6/1990 - 1/6/1990 - 1/6/1990 - 1/6/1990 - 1/6/1990 - 1/6/1990 - 1/6/1990 - 1/6/1990 - 1/6/1990 - 1/6/1990 - 1/6/1990 - 1/6/1990 - 1/6/1990 - 1/6/1990 - 1/6/1990 - 1/6/1990 - 1/6/1990 - 1/6/1990 - 1/6/1990 - 1/6/1990 - 1/6/1990 - 1/6/1990 - 1/6/1990 - 1/6/1990 - 1/6/1990 - 1/6/1990 - 1/6/1990 - 1/6/1990 - 1/6/1990 - 1/6/1990 - 1/6/1990 - 1/6/1990 - 1/6/1990 - 1/6/1990 - 1/6/1990 - 1/6/1990 - 1/6/1990 - 1/6/1990 - 1/6/1990 - 1/6/1990 - 1/6/1990 - 1/6/1990 - 1/6/1990 - 1/6/1990 - 1/6/1990 - 1/6/1990 - 1/6/1990 - 1/6/1990 - 1/6/1990 - 1/6/1990 - 1/6/1990 - 1/6/1990 - 1/6/1990 - 1/6/1990 - 1/6/1990 - 1/6/1990 - 1/6/1990 - 1/6/1990 - 1/6/1990 - 1/6/1990 - 1/6/1990 - 1/6/1990 - 1/6/1990 - 1/6/1990 - 1/6/1990 - 1/6/1990 - 1/6/1990 - 1/6/1990 - 1/6/1990 - 1/6/1990 - 1/6/1990 - 1/6/1990 - 1/6/1990 - 1/6/1990 - 1/6/1990 - 1/6/1990 - 1/6/1990 - 1/6/1990 - 1/6/1990 - 1/6/1990 - 1/6/1990 - 1/6/1990 - 1/6/1990 - 1/6/1990 - 1/6/1990 - 1/6/1990 - 1/6/1990 - 1/6/1990 - 1/6/1990 - 1/6/1990 - 1/6/1990 - 1/6/1990 - 1/6/1990 - 1/6/1990 - 1/6/1990 - 1/6/1990 - 1/6/1990 - 1/6/1990 - 1/6/1990 - 1/6/1990 - 1/6/1990 - 1/6/1990 - 1/6/1990 - 1/6/1990 - 1/6/1990 - 1/6/1990 - 1/6/1990 - 1/6/1990 - 1/6/1990 - 1/6/1990 - 1/6/1990 - 1/6/1990 - 1/6/1990 - 1/6/1990 - 1/6/1990 - 1/6/1990 - 1/6/1990 - 1/6/1990 - 1/6/1990 - 1/6/1990 - 1/6/1990 - 1/6/1990 - 1/6/1990 - 1/6/1990 - 1/6/1990 - 1/6/1990 - 1/6/1990 - 1/6/1990 - 1/6/1990 - 1/6/1990 - 1/6/1990 - 1/6/1990 - 1/6/1990 - 1/6/1990 - 1/6/1990 - 1/6/1990 - 1/6/1990 - 1/6/1990 - 1/6/1990 - 1/6/1990 - 1/6/1990 - 1/6/1990 - 1/6/1990 - 1/6/1990 - 1/6/1990 - 1/6/1990 - 1/6/1990 - 1/6/1990 - 1/6/1990 - 1/6/1990 - 1/6/1990 - 1/6/1990 - 1/6/1990 - 1/6/1990 - 1/6/1990 - 1/6/1990 - 1/6/1990 - 1/6/1990 - 1/6/1990 - 1/6/1990 - 1/6/1990 - 1/6/1990 - 1/6/1990 - 1/6/1990 - 1/6/1990 - 1/6/1990 |
| 16-13-202-002-0000 16-02-329-019-0000 16-02-329-019-0000 16-02-313-036-0000 17-18-102-051-0000 16-13-201-008-0000 16-13-103-011-0000 16-13-103-011-0000 16-13-103-011-0000 16-13-201-015-0000 16-13-201-015-0000 16-13-201-016-0000 16-13-103-001-0000 16-13-105-001-0000 16-13-105-001-0000 16-13-105-001-0000 16-13-232-006-0000 16-13-232-006-0000 16-13-230-034-0000 16-11-113-019-0000 16-11-113-019-0000 16-11-113-019-0000 16-11-113-019-0000 16-11-113-019-0000 16-11-113-019-0000 16-11-113-019-0000 16-11-113-019-0000 16-11-113-019-0000 16-11-113-019-0000 16-11-113-019-0000 16-11-113-019-0000 16-11-113-019-0000 17-07-328-045-0000 | 2565 W MADISON ST 854 N RIDGEWAY AVE 3035 W LAKE ST 1024 N RIDGEWAY AVE 2120 W MONROE ST 2662 W MONROE ST 2921 W MADISON ST 2915 W MADISON ST 2915 W MADISON ST 29162 W MONROE ST 2909 W MADISON ST 2624 W MONROE ST 2843 W LAKE ST 2957 W MADISON ST 2627 W MONROE ST 2843 W LAKE ST 2957 W MADISON ST 2855 W MADISON ST 24 N CAMPBELL AVE 24 N CAMPBELL AVE 2645 W WILCOX ST 214 N ALBANY AVE 2739 W GLADYS AVE 2936 W MADISON ST 1519 N TROY ST 627 N AVERS AVE 2551 W LAKE ST | Owned by City | C2-2 C1-2 RM-5 M1-2 RS-3 PD 575 RM-5 C1-2 C1-2 RM-5 C1-2 C1-2 C1-2 C1-2 C1-2 M1-1 RT-4 RT-4 C1-2 RT-4 RT-4 RT-4 C1-2 RS-3 RS-3 RS-3 RS-3 RS-3 RS-3 RS-3 RS-3 | 27 NEAR WEST SIDE 27 NEAR WEST SIDE 27 NEAR WEST SIDE 27 HEAR WEST SIDE 28 FAST GARFIELD PARK 27 NEAR WEST SIDE 27 EAST GARFIELD PARK 27 EAST GARFIELD PARK 28 FAST GARFIELD PARK 29 EAST GARFIELD PARK 20 EAST GARFIELD PARK 21 EAST GARFIELD PARK 22 EAST GARFIELD PARK 23 EAST GARFIELD PARK 24 EAST GARFIELD PARK 25 EAST GARFIELD PARK 26 EAST GARFIELD PARK 27 EAST GARFIELD PARK 28 EAST GARFIELD PARK 29 EAST GARFIELD PARK 21 EAST GARFIELD PARK 21 EAST GARFIELD PARK 22 EAST GARFIELD PARK 23 EAST GARFIELD PARK 24 EAST GARFIELD PARK 25 EAST GARFIELD PARK 26 EAST GARFIELD PARK 27 HUMBOLDT PARK 27 HUMBOLDT PARK 27 NEAR WEST SIDE 27 NEAR WEST SIDE 27 NEAR WEST SIDE 27 NEAR WEST SIDE | Partially Verified Verified Verified Unverified | 10/22/1998 - 1/6/1999 - 1/6/1999 - 1/6/1999 - 1/6/1990 - 1/6/1990 - 1/6/1990 - 1/6/1990 - 1/6/1990 - 1/6/1990 - 1/6/1990 - 1/6/1990 - 1/6/1990 - 1/6/1990 - 1/6/1990 - 1/6/1990 - 1/6/1990 - 1/6/1990 - 1/6/1990 - 1/6/1990 - 1/6/1990 - 1/6/1990 - 1/6/1990 - 1/6/1990 - 1/6/1990 - 1/6/1990 - 1/6/1990 - 1/6/1990 - 1/6/1990 - 1/6/1990 - 1/6/1990 - 1/6/1990 - 1/6/1990 - 1/6/1990 - 1/6/1990 - 1/6/1990 - 1/6/1990 - 1/6/1990 - 1/6/1990 - 1/6/1990 - 1/6/1990 - 1/6/1990 - 1/6/1990 - 1/6/1990 - 1/6/1990 - 1/6/1990 - 1/6/1990 - 1/6/1990 - 1/6/1990 - 1/6/1990 - 1/6/1990 - 1/6/1990 - 1/6/1990 - 1/6/1990 - 1/6/1990 - 1/6/1990 - 1/6/1990 - 1/6/1990 - 1/6/1990 - 1/6/1990 - 1/6/1990 - 1/6/1990 - 1/6/1990 - 1/6/1990 - 1/6/1990 - 1/6/1990 - 1/6/1990 - 1/6/1990 - 1/6/1990 - 1/6/1990 - 1/6/1990 - 1/6/1990 - 1/6/1990 - 1/6/1990 - 1/6/1990 - 1/6/1990 - 1/6/1990 - 1/6/1990 - 1/6/1990 - 1/6/1990 - 1/6/1990 - 1/6/1990 - 1/6/1990 - 1/6/1990 - 1/6/1990 - 1/6/1990 - 1/6/1990 - 1/6/1990 - 1/6/1990 - 1/6/1990 - 1/6/1990 - 1/6/1990 - 1/6/1990 - 1/6/1990 - 1/6/1990 - 1/6/1990 - 1/6/1990 - 1/6/1990 - 1/6/1990 - 1/6/1990 - 1/6/1990 - 1/6/1990 - 1/6/1990 - 1/6/1990 - 1/6/1990 - 1/6/1990 - 1/6/1990 - 1/6/1990 - 1/6/1990 - 1/6/1990 - 1/6/1990 - 1/6/1990 - 1/6/1990 - 1/6/1990 - 1/6/1990 - 1/6/1990 - 1/6/1990 - 1/6/1990 - 1/6/1990 - 1/6/1990 - 1/6/1990 - 1/6/1990 - 1/6/1990 - 1/6/1990 - 1/6/1990 - 1/6/1990 - 1/6/1990 - 1/6/1990 - 1/6/1990 - 1/6/1990 - 1/6/1990 - 1/6/1990 - 1/6/1990 - 1/6/1990 - 1/6/1990 - 1/6/1990 - 1/6/1990 - 1/6/1990 - 1/6/1990 - 1/6/1990 - 1/6/1990 - 1/6/1990 - 1/6/1990 - 1/6/1990 - 1/6/1990 - 1/6/1990 - 1/6/1990 - 1/6/1990 - 1/6/1990 - 1/6/1990 - 1/6/1990 - 1/6/1990 - 1/6/1990 - 1/6/1990 - 1/6/1990 - 1/6/1990 - 1/6/1990 - 1/6/1990 - 1/6/1990 - 1/6/1990 - 1/6/1990 - 1/6/1990 - 1/6/1990 - 1/6/1990 - 1/6/1990 - 1/6/1990 - 1/6/1990 - 1/6/1990 - 1/6/1990 - 1/6/1990 - 1/6/1990 - 1/6/1990 - 1/6/1990 - 1/6/1990 - 1/6/1990 - 1/6/1990 - 1/6/1990 - 1/6/1990 - 1/6/1990 - 1/6/1990 - 1/6/1990 - 1/6/1990 - 1/6/1990 - 1/6/1990 - 1/6/1990 - 1/6/1990 |
| 16-13-202-002-0000 16-02-329-019-0000 16-02-329-019-0000 16-02-313-036-0000 17-18-102-051-0000 16-13-103-011-0000 16-13-103-011-0000 16-13-103-012-0000 16-13-103-012-0000 16-13-201-015-0000 16-13-201-016-0000 16-13-201-016-0000 16-13-105-001-0000 16-13-105-001-0000 16-13-105-001-0000 16-13-105-001-0000 16-12-320-00000 16-13-209-007-0000 16-12-330-034-0000 16-12-330-034-0000 16-12-416-009-0000 16-12-416-009-0000 16-12-416-009-0000 16-17-07-328-045-0000 16-13-209-038-0000 | 2565 W MADISON ST 854 N RIDGEWAY AVE 3035 W LAKE ST 1024 N RIDGEWAY AVE 2120 W MONROE ST 2662 W MONROE ST 2951 W MADISON ST 2915 W MADISON ST 2915 W MADISON ST 29624 W MONROE ST 2999 W MADISON ST 2622 W MONROE ST 2999 W MADISON ST 2622 W MONROE ST 2843 W LAKE ST 2957 W MADISON ST 2007 W LAKE ST 24 N CAMPBELL AVE 2645 W WILCOX ST 214 N ALBANY AVE 2739 W GLADYS AVE 2936 W MADISON ST 199 N TROY ST 627 N AVERS AVE 2551 W LAKE ST 2339 W WARREN BLVD 2608 W ADAMS ST | Owned by City | C2-2 C1-2 RM-5 M1-2 RS-3 PD 575 RM-5 C1-2 C1-2 C1-2 C1-2 C1-2 C1-2 C1-2 C1-2 | 27 NEAR WEST SIDE 27 NEAR WEST SIDE 27 NEAR WEST SIDE 27 NEAR WEST SIDE 27 HUMBOLDT PARK 27 EAST GARFIELD PARK 27 NEAR WEST SIDE 28 HUMBOLDT PARK 27 NEAR WEST SIDE 28 EAST GARFIELD PARK 27 EAST GARFIELD PARK 27 EAST GARFIELD PARK 27 EAST GARFIELD PARK 27 EAST GARFIELD PARK 28 EAST GARFIELD PARK 29 EAST GARFIELD PARK 20 EAST GARFIELD PARK 21 EAST GARFIELD PARK 22 EAST GARFIELD PARK 23 EAST GARFIELD PARK 24 EAST GARFIELD PARK 25 EAST GARFIELD PARK 26 EAST GARFIELD PARK 27 EAST GARFIELD PARK 28 EAST GARFIELD PARK 27 EAST GARFIELD PARK 28 EAST GARFIELD PARK 27 EAST GARFIELD PARK 27 EAST GARFIELD PARK 27 HUMBOLDT PARK 27 HUMBOLDT PARK 27 HUMBOLDT PARK 27 NEAR WEST SIDE 28 NEAR WEST SIDE | Partially Verified Verified Verified Unverified | 10/22/1998 - 1/6/1999 - 1/6/1999 - 1/6/1999 - 1/6/1990 - 1/6/1990 - 1/6/1990 - 1/6/1990 - 1/6/1990 - 1/6/1990 - 1/6/1990 - 1/6/1990 - 1/6/1990 - 1/6/1990 - 1/6/1990 - 1/6/1990 - 1/6/1990 - 1/6/1990 - 1/6/1990 - 1/6/1990 - 1/6/1990 - 1/6/1990 - 1/6/1990 - 1/6/1990 - 1/6/1990 - 1/6/1990 - 1/6/1990 - 1/6/1990 - 1/6/1990 - 1/6/1990 - 1/6/1990 - 1/6/1990 - 1/6/1990 - 1/6/1990 - 1/6/1990 - 1/6/1990 - 1/6/1990 - 1/6/1990 - 1/6/1990 - 1/6/1990 - 1/6/1990 - 1/6/1990 - 1/6/1990 - 1/6/1990 - 1/6/1990 - 1/6/1990 - 1/6/1990 - 1/6/1990 - 1/6/1990 - 1/6/1990 - 1/6/1990 - 1/6/1990 - 1/6/1990 - 1/6/1990 - 1/6/1990 - 1/6/1990 - 1/6/1990 - 1/6/1990 - 1/6/1990 - 1/6/1990 - 1/6/1990 - 1/6/1990 - 1/6/1990 - 1/6/1990 - 1/6/1990 - 1/6/1990 - 1/6/1990 - 1/6/1990 - 1/6/1990 - 1/6/1990 - 1/6/1990 - 1/6/1990 - 1/6/1990 - 1/6/1990 - 1/6/1990 - 1/6/1990 - 1/6/1990 - 1/6/1990 - 1/6/1990 - 1/6/1990 - 1/6/1990 - 1/6/1990 - 1/6/1990 - 1/6/1990 - 1/6/1990 - 1/6/1990 - 1/6/1990 - 1/6/1990 - 1/6/1990 - 1/6/1990 - 1/6/1990 - 1/6/1990 - 1/6/1990 - 1/6/1990 - 1/6/1990 - 1/6/1990 - 1/6/1990 - 1/6/1990 - 1/6/1990 - 1/6/1990 - 1/6/1990 - 1/6/1990 - 1/6/1990 - 1/6/1990 - 1/6/1990 - 1/6/1990 - 1/6/1990 - 1/6/1990 - 1/6/1990 - 1/6/1990 - 1/6/1990 - 1/6/1990 - 1/6/1990 - 1/6/1990 - 1/6/1990 - 1/6/1990 - 1/6/1990 - 1/6/1990 - 1/6/1990 - 1/6/1990 - 1/6/1990 - 1/6/1990 - 1/6/1990 - 1/6/1990 - 1/6/1990 - 1/6/1990 - 1/6/1990 - 1/6/1990 - 1/6/1990 - 1/6/1990 - 1/6/1990 - 1/6/1990 - 1/6/1990 - 1/6/1990 - 1/6/1990 - 1/6/1990 - 1/6/1990 - 1/6/1990 - 1/6/1990 - 1/6/1990 - 1/6/1990 - 1/6/1990 - 1/6/1990 - 1/6/1990 - 1/6/1990 - 1/6/1990 - 1/6/1990 - 1/6/1990 - 1/6/1990 - 1/6/1990 - 1/6/1990 - 1/6/1990 - 1/6/1990 - 1/6/1990 - 1/6/1990 - 1/6/1990 - 1/6/1990 - 1/6/1990 - 1/6/1990 - 1/6/1990 - 1/6/1990 - 1/6/1990 - 1/6/1990 - 1/6/1990 - 1/6/1990 - 1/6/1990 - 1/6/1990 - 1/6/1990 - 1/6/1990 - 1/6/1990 - 1/6/1990 - 1/6/1990 - 1/6/1990 - 1/6/1990 - 1/6/1990 - 1/6/1990 - 1/6/1990 - 1/6/1990 - 1/6/1990 - 1/6/1990 - 1/6/1990 - 1/6/1990 - 1/6/1990 - 1/6/1990 - 1/6/1990 - 1/6/1990 |
| 16-13-202-002-0000 16-02-329-019-0000 16-02-329-019-0000 16-02-313-036-0000 17-18-102-051-0000 16-13-103-011-0000 16-13-103-011-0000 16-13-103-011-0000 16-13-103-011-0000 16-13-103-011-0000 16-13-103-014-0000 16-13-103-014-0000 16-13-103-046-0000 16-13-103-046-0000 16-13-103-046-0000 16-13-103-046-0000 16-13-103-046-0000 16-13-103-046-0000 16-13-103-046-0000 16-13-103-046-0000 16-13-103-046-0000 16-13-103-046-0000 16-13-103-046-0000 16-13-103-046-0000 16-13-103-046-0000 16-13-103-046-0000 16-13-103-046-0000 16-13-103-046-0000 16-13-103-046-0000 16-13-103-046-0000 16-13-103-046-0000 16-13-103-046-0000 16-13-103-046-0000 16-13-103-046-0000 16-13-103-046-0000 16-13-103-046-0000 16-13-103-046-00000 16-13-103-046-0000 16-13-103-046-0000 16-13-103-046-0000 16-13-103-046-0000 16-13-103-046-0000 16-13-103-046-0000 | 2565 W MADISON ST 854 N RIDGEWAY AVE 3035 W LAKE ST 1024 N RIDGEWAY AVE 2120 W MONROE ST 2662 W MONROE ST 2921 W MADISON ST 2921 W MADISON ST 2624 W MONROE ST 2624 W MONROE ST 2628 W MONROE ST 2629 W MONROE ST 2622 W MONROE ST 2622 W MONROE ST 2622 W MADISON ST 2622 W MADISON ST 2622 W MADISON ST 2622 W MADISON ST 243 W LAKE ST 2957 W MADISON ST 2007 W LAKE ST 24 N CAMPBELL AVE 245 W WILCOX ST 214 N ALBANY AVE 2739 W GLADYS AVE 2936 W MADISON ST 519 N TROY ST 627 N AVERS AVE 2551 W LAKE ST 2339 W WARREN BLVD 2608 W ADAMS ST 2527 W LAKE ST | Owned by City | C2-2 C1-2 RM-5 M1-2 RS-3 PD 575 RM-5 C1-2 RM-5 C1-2 RM-5 C1-2 C1-2 C1-2 C1-2 C1-2 M1-1 M1-2 RT-4 RT-4 RT-4 RT-4 PD 843 PMD 4 | 27 NEAR WEST SIDE 27 NEAR WEST SIDE 27 NEAR WEST SIDE 27 NEAR WEST SIDE 27 HUMBOLDT PARK 27 EAST GARRIELD PARK 27 EAST GARRIELD PARK 27 NEAR WEST SIDE 27 EAST GARRIELD PARK 27 EAST GARRIELD PARK 28 EAST GARRIELD PARK 29 EAST GARRIELD PARK 20 EAST GARRIELD PARK 20 EAST GARRIELD PARK 21 EAST GARRIELD PARK 22 EAST GARRIELD PARK 23 EAST GARRIELD PARK 24 EAST GARRIELD PARK 26 EAST GARRIELD PARK 27 EAST GARRIELD PARK 28 EAST GARRIELD PARK 29 EAST GARRIELD PARK 21 EAST GARRIELD PARK 22 EAST GARRIELD PARK 23 EAST GARRIELD PARK 24 EAST GARRIELD PARK 25 EAST GARRIELD PARK 26 EAST GARRIELD PARK 27 EAST GARRIELD PARK 28 EAST GARRIELD PARK 29 EAST GARRIELD PARK 21 EAST GARRIELD PARK 22 EAST GARRIELD PARK 23 HUMBOLDT PARK 24 HUMBOLDT PARK 25 NEAR WEST SIDE 26 NEAR WEST SIDE 27 NEAR WEST SIDE 27 NEAR WEST SIDE 27 NEAR WEST SIDE | Partially Verified Partially Verified Verified Unverified Unverified Verified Unverified | 10/22/1998 - 1/6/1999 - 1/6/1999 - 1/6/1999 - 1/6/1990 - 1/6/1990 - 1/6/1990 - 1/6/1990 - 1/6/1990 - 1/6/1990 - 1/6/1990 - 1/6/1990 - 1/6/1990 - 1/6/1990 - 1/6/1990 - 1/6/1990 - 1/6/1990 - 1/6/1990 - 1/6/1990 - 1/6/1990 - 1/6/1990 - 1/6/1990 - 1/6/1990 - 1/6/1990 - 1/6/1990 - 1/6/1990 - 1/6/1990 - 1/6/1990 - 1/6/1990 - 1/6/1990 - 1/6/1990 - 1/6/1990 - 1/6/1990 - 1/6/1990 - 1/6/1990 - 1/6/1990 - 1/6/1990 - 1/6/1990 - 1/6/1990 - 1/6/1990 - 1/6/1990 - 1/6/1990 - 1/6/1990 - 1/6/1990 - 1/6/1990 - 1/6/1990 - 1/6/1990 - 1/6/1990 - 1/6/1990 - 1/6/1990 - 1/6/1990 - 1/6/1990 - 1/6/1990 - 1/6/1990 - 1/6/1990 - 1/6/1990 - 1/6/1990 - 1/6/1990 - 1/6/1990 - 1/6/1990 - 1/6/1990 - 1/6/1990 - 1/6/1990 - 1/6/1990 - 1/6/1990 - 1/6/1990 - 1/6/1990 - 1/6/1990 - 1/6/1990 - 1/6/1990 - 1/6/1990 - 1/6/1990 - 1/6/1990 - 1/6/1990 - 1/6/1990 - 1/6/1990 - 1/6/1990 - 1/6/1990 - 1/6/1990 - 1/6/1990 - 1/6/1990 - 1/6/1990 - 1/6/1990 - 1/6/1990 - 1/6/1990 - 1/6/1990 - 1/6/1990 - 1/6/1990 - 1/6/1990 - 1/6/1990 - 1/6/1990 - 1/6/1990 - 1/6/1990 - 1/6/1990 - 1/6/1990 - 1/6/1990 - 1/6/1990 - 1/6/1990 - 1/6/1990 - 1/6/1990 - 1/6/1990 - 1/6/1990 - 1/6/1990 - 1/6/1990 - 1/6/1990 - 1/6/1990 - 1/6/1990 - 1/6/1990 - 1/6/1990 - 1/6/1990 - 1/6/1990 - 1/6/1990 - 1/6/1990 - 1/6/1990 - 1/6/1990 - 1/6/1990 - 1/6/1990 - 1/6/1990 - 1/6/1990 - 1/6/1990 - 1/6/1990 - 1/6/1990 - 1/6/1990 - 1/6/1990 - 1/6/1990 - 1/6/1990 - 1/6/1990 - 1/6/1990 - 1/6/1990 - 1/6/1990 - 1/6/1990 - 1/6/1990 - 1/6/1990 - 1/6/1990 - 1/6/1990 - 1/6/1990 - 1/6/1990 - 1/6/1990 - 1/6/1990 - 1/6/1990 - 1/6/1990 - 1/6/1990 - 1/6/1990 - 1/6/1990 - 1/6/1990 - 1/6/1990 - 1/6/1990 - 1/6/1990 - 1/6/1990 - 1/6/1990 - 1/6/1990 - 1/6/1990 - 1/6/1990 - 1/6/1990 - 1/6/1990 - 1/6/1990 - 1/6/1990 - 1/6/1990 - 1/6/1990 - 1/6/1990 - 1/6/1990 - 1/6/1990 - 1/6/1990 - 1/6/1990 - 1/6/1990 - 1/6/1990 - 1/6/1990 - 1/6/1990 - 1/6/1990 - 1/6/1990 - 1/6/1990 - 1/6/1990 - 1/6/1990 - 1/6/1990 - 1/6/1990 - 1/6/1990 - 1/6/1990 - 1/6/1990 - 1/6/1990 - 1/6/1990 - 1/6/1990 - 1/6/1990 - 1/6/1990 - 1/6/1990 - 1/6/1990 - 1/6/1990 |
| 16-13-202-002-0000 16-02-329-019-0000 16-02-329-019-0000 16-02-313-036-0000 17-18-102-051-0000 16-13-201-008-0000 16-13-103-011-0000 16-13-103-011-0000 16-13-103-011-0000 16-13-201-015-0000 16-13-201-015-0000 16-13-201-016-0000 16-13-103-046-0000 16-13-105-001-0000 16-13-105-001-0000 16-13-105-001-0000 16-13-229-007-0000 16-13-239-006-0000 16-11-113-019-0000 16-12-112-017-01000 16-11-113-019-0000 16-11-113-019-0000 16-11-2-16-009-0000 16-11-2-16-009-0000 16-11-2-16-009-0000 16-11-2-16-009-0000 16-11-2-16-009-0000 16-11-113-019-0000 16-11-113-019-0000 16-11-114-1019-0000 16-11-114-1019-0000 16-11-114-1019-0000 16-11-114-1019-0000 16-11-114-1019-0000 16-11-114-1019-0000 16-11-114-1019-0000 16-11-114-1019-0000 16-11-114-1019-0000 16-11-114-1019-0000 16-11-114-1019-0000 16-11-114-1019-0000 | 2565 W MADISON ST 854 N RIDGEWAY AVE 3035 W LAKE ST 1024 N RIDGEWAY AVE 2120 W MONROE ST 2662 W MONROE ST 2921 W MADISON ST 2915 W MADISON ST 2915 W MADISON ST 2909 W MADISON ST 2624 W MONROE ST 2909 W MADISON ST 2622 W MONROE ST 2843 W LAKE ST 2957 W MADISON ST 2622 W MONROE ST 2843 W LAKE ST 2957 W MADISON ST 2855 W MADISON ST 24007 W LAKE ST 24 N CAMPBELL AVE 2645 W WILCOX ST 214 N ALBANY AVE 2739 W GLADYS AVE 2936 W MADISON ST 519 N TROY ST 627 N AVERS AVE 2551 W LAKE ST 2339 W WARREN BLVD 2608 W ADAMS ST 2527 W LAKE ST | Owned by City | C2-2 C1-2 RM-5 M1-2 RS-3 PD 575 RM-5 C1-2 C1-2 RM-5 C1-2 C1-2 C1-2 C1-2 C1-2 C1-2 C1-2 C1-2 | 27 NEAR WEST SIDE 27 NEAR WEST SIDE 27 NEAR WEST SIDE 27 HEAR WEST SIDE 27 HEAR WEST SIDE 27 HUMBOLDT PARK 27 EAST GARFIELD PARK 27 NEAR WEST SIDE 27 EAST GARFIELD PARK 27 EAST GARFIELD PARK 27 EAST GARFIELD PARK 28 EAST GARFIELD PARK 29 EAST GARFIELD PARK 20 EAST GARFIELD PARK 21 EAST GARFIELD PARK 22 EAST GARFIELD PARK 23 EAST GARFIELD PARK 24 EAST GARFIELD PARK 25 EAST GARFIELD PARK 26 EAST GARFIELD PARK 27 EAST GARFIELD PARK 28 EAST GARFIELD PARK 29 EAST GARFIELD PARK 21 EAST GARFIELD PARK 21 EAST GARFIELD PARK 22 EAST GARFIELD PARK 23 EAST GARFIELD PARK 24 HUMBOLDT PARK 25 HUMBOLDT PARK 26 HUMBOLDT PARK 27 NEAR WEST SIDE 27 EAST GARFIELD PARK 27 NEAR WEST SIDE 28 EAST GARFIELD PARK 27 NEAR WEST SIDE | Partially Verified Verified Verified Unverified | 10/22/1998 - 1/6/1999 - 1/6/1999 - 1/6/1999 - 1/6/1990 - 1/6/1990 - 1/6/1990 - 1/6/1990 - 1/6/1990 - 1/6/1990 - 1/6/1990 - 1/6/1990 - 1/6/1990 - 1/6/1990 - 1/6/1990 - 1/6/1990 - 1/6/1990 - 1/6/1990 - 1/6/1990 - 1/6/1990 - 1/6/1990 - 1/6/1990 - 1/6/1990 - 1/6/1990 - 1/6/1990 - 1/6/1990 - 1/6/1990 - 1/6/1990 - 1/6/1990 - 1/6/1990 - 1/6/1990 - 1/6/1990 - 1/6/1990 - 1/6/1990 - 1/6/1990 - 1/6/1990 - 1/6/1990 - 1/6/1990 - 1/6/1990 - 1/6/1990 - 1/6/1990 - 1/6/1990 - 1/6/1990 - 1/6/1990 - 1/6/1990 - 1/6/1990 - 1/6/1990 - 1/6/1990 - 1/6/1990 - 1/6/1990 - 1/6/1990 - 1/6/1990 - 1/6/1990 - 1/6/1990 - 1/6/1990 - 1/6/1990 - 1/6/1990 - 1/6/1990 - 1/6/1990 - 1/6/1990 - 1/6/1990 - 1/6/1990 - 1/6/1990 - 1/6/1990 - 1/6/1990 - 1/6/1990 - 1/6/1990 - 1/6/1990 - 1/6/1990 - 1/6/1990 - 1/6/1990 - 1/6/1990 - 1/6/1990 - 1/6/1990 - 1/6/1990 - 1/6/1990 - 1/6/1990 - 1/6/1990 - 1/6/1990 - 1/6/1990 - 1/6/1990 - 1/6/1990 - 1/6/1990 - 1/6/1990 - 1/6/1990 - 1/6/1990 - 1/6/1990 - 1/6/1990 - 1/6/1990 - 1/6/1990 - 1/6/1990 - 1/6/1990 - 1/6/1990 - 1/6/1990 - 1/6/1990 - 1/6/1990 - 1/6/1990 - 1/6/1990 - 1/6/1990 - 1/6/1990 - 1/6/1990 - 1/6/1990 - 1/6/1990 - 1/6/1990 - 1/6/1990 - 1/6/1990 - 1/6/1990 - 1/6/1990 - 1/6/1990 - 1/6/1990 - 1/6/1990 - 1/6/1990 - 1/6/1990 - 1/6/1990 - 1/6/1990 - 1/6/1990 - 1/6/1990 - 1/6/1990 - 1/6/1990 - 1/6/1990 - 1/6/1990 - 1/6/1990 - 1/6/1990 - 1/6/1990 - 1/6/1990 - 1/6/1990 - 1/6/1990 - 1/6/1990 - 1/6/1990 - 1/6/1990 - 1/6/1990 - 1/6/1990 - 1/6/1990 - 1/6/1990 - 1/6/1990 - 1/6/1990 - 1/6/1990 - 1/6/1990 - 1/6/1990 - 1/6/1990 - 1/6/1990 - 1/6/1990 - 1/6/1990 - 1/6/1990 - 1/6/1990 - 1/6/1990 - 1/6/1990 - 1/6/1990 - 1/6/1990 - 1/6/1990 - 1/6/1990 - 1/6/1990 - 1/6/1990 - 1/6/1990 - 1/6/1990 - 1/6/1990 - 1/6/1990 - 1/6/1990 - 1/6/1990 - 1/6/1990 - 1/6/1990 - 1/6/1990 - 1/6/1990 - 1/6/1990 - 1/6/1990 - 1/6/1990 - 1/6/1990 - 1/6/1990 - 1/6/1990 - 1/6/1990 - 1/6/1990 - 1/6/1990 - 1/6/1990 - 1/6/1990 - 1/6/1990 - 1/6/1990 - 1/6/1990 - 1/6/1990 - 1/6/1990 - 1/6/1990 - 1/6/1990 - 1/6/1990 - 1/6/1990 - 1/6/1990 - 1/6/1990 - 1/6/1990 |
| 16-13-202-002-0000 16-02-329-019-0000 16-02-313-036-0000 17-18-102-051-0000 16-13-103-011-0000 16-13-103-011-0000 16-13-103-011-0000 16-13-103-012-0000 16-13-103-014-0000 16-13-201-015-0000 16-13-201-016-0000 16-13-105-001-0000 16-13-105-001-0000 16-13-105-001-0000 16-13-105-001-0000 16-13-209-007-0000 16-13-209-007-0000 16-12-330-034-0000 16-12-330-034-0000 16-11-113-019-0000 16-12-416-009-0000 16-12-416-009-0000 16-13-209-038-0000 16-13-209-038-0000 16-13-219-016-00000 16-11-113-019-0000 16-11-113-019-0000 16-11-113-019-0000 16-11-113-019-0000 16-11-113-019-0000 16-11-113-019-0000 16-11-113-019-0000 16-11-113-019-0000 16-11-113-019-0000 16-11-113-019-0000 16-11-113-019-0000 16-11-113-019-0000 16-11-113-019-0000 16-11-113-019-0000 16-11-113-019-0000 16-11-113-019-0000 | 2565 W MADISON ST 854 N RIDGEWAY AVE 3035 W LAKE ST 1024 N RIDGEWAY AVE 2120 W MONROE ST 2662 W MONROE ST 2951 W MADISON ST 2915 W MADISON ST 2915 W MADISON ST 2952 W MONROE ST 2999 W MADISON ST 2622 W MONROE ST 2999 W MADISON ST 2622 W MONROE ST 2843 W LAKE ST 2957 W MADISON ST 2007 W LAKE ST 24 N CAMPBELL AVE 2645 W WILCOX ST 214 N ALBANY AVE 2739 W GLADYS AVE 2936 W MADISON ST 191 N TROY ST 627 N AVERS AVE 2551 W LAKE ST 2339 W WARREN BLVD 2668 W ADAMS ST 2527 W LAKE ST 2524 W MAPYOLE AVE 560 N TRUMBULL AVE | Owned by City | C2-2 C1-2 RM-5 M1-2 RS-3 PD 575 RM-5 C1-2 RM-5 C1-2 RM-5 C1-2 C1-2 C1-2 C1-2 C1-2 C1-2 C1-2 C1-2 | 27 NEAR WEST SIDE 27 NEAR WEST SIDE 27 NEAR WEST SIDE 27 NEAR WEST SIDE 27 HUMBOLDT PARK 27 EAST GARFIELD PARK 27 HUMBOLDT PARK 27 NEAR WEST SIDE 28 EAST GARFIELD PARK 27 EAST GARFIELD PARK 28 EAST GARFIELD PARK 29 EAST GARFIELD PARK 20 EAST GARFIELD PARK 21 EAST GARFIELD PARK 22 EAST GARFIELD PARK 23 EAST GARFIELD PARK 24 EAST GARFIELD PARK 25 EAST GARFIELD PARK 26 EAST GARFIELD PARK 27 EAST GARFIELD PARK 27 EAST GARFIELD PARK 28 EAST GARFIELD PARK 29 EAST GARFIELD PARK 21 HUMBOLDT PARK 21 HUMBOLDT PARK 27 NEAR WEST SIDE | Partially Verified Verified Verified Unverified Unverif | 10/22/1998 - 1/6/1999 - 1/6/1999 - 1/6/1999 - 1/6/1990 - 1/6/1990 - 1/6/1990 - 1/6/1990 - 1/6/1990 - 1/6/1990 - 1/6/1990 - 1/6/1990 - 1/6/1990 - 1/6/1990 - 1/6/1990 - 1/6/1990 - 1/6/1990 - 1/6/1990 - 1/6/1990 - 1/6/1990 - 1/6/1990 - 1/6/1990 - 1/6/1990 - 1/6/1990 - 1/6/1990 - 1/6/1990 - 1/6/1990 - 1/6/1990 - 1/6/1990 - 1/6/1990 - 1/6/1990 - 1/6/1990 - 1/6/1990 - 1/6/1990 - 1/6/1990 - 1/6/1990 - 1/6/1990 - 1/6/1990 - 1/6/1990 - 1/6/1990 - 1/6/1990 - 1/6/1990 - 1/6/1990 - 1/6/1990 - 1/6/1990 - 1/6/1990 - 1/6/1990 - 1/6/1990 - 1/6/1990 - 1/6/1990 - 1/6/1990 - 1/6/1990 - 1/6/1990 - 1/6/1990 - 1/6/1990 - 1/6/1990 - 1/6/1990 - 1/6/1990 - 1/6/1990 - 1/6/1990 - 1/6/1990 - 1/6/1990 - 1/6/1990 - 1/6/1990 - 1/6/1990 - 1/6/1990 - 1/6/1990 - 1/6/1990 - 1/6/1990 - 1/6/1990 - 1/6/1990 - 1/6/1990 - 1/6/1990 - 1/6/1990 - 1/6/1990 - 1/6/1990 - 1/6/1990 - 1/6/1990 - 1/6/1990 - 1/6/1990 - 1/6/1990 - 1/6/1990 - 1/6/1990 - 1/6/1990 - 1/6/1990 - 1/6/1990 - 1/6/1990 - 1/6/1990 - 1/6/1990 - 1/6/1990 - 1/6/1990 - 1/6/1990 - 1/6/1990 - 1/6/1990 - 1/6/1990 - 1/6/1990 - 1/6/1990 - 1/6/1990 - 1/6/1990 - 1/6/1990 - 1/6/1990 - 1/6/1990 - 1/6/1990 - 1/6/1990 - 1/6/1990 - 1/6/1990 - 1/6/1990 - 1/6/1990 - 1/6/1990 - 1/6/1990 - 1/6/1990 - 1/6/1990 - 1/6/1990 - 1/6/1990 - 1/6/1990 - 1/6/1990 - 1/6/1990 - 1/6/1990 - 1/6/1990 - 1/6/1990 - 1/6/1990 - 1/6/1990 - 1/6/1990 - 1/6/1990 - 1/6/1990 - 1/6/1990 - 1/6/1990 - 1/6/1990 - 1/6/1990 - 1/6/1990 - 1/6/1990 - 1/6/1990 - 1/6/1990 - 1/6/1990 - 1/6/1990 - 1/6/1990 - 1/6/1990 - 1/6/1990 - 1/6/1990 - 1/6/1990 - 1/6/1990 - 1/6/1990 - 1/6/1990 - 1/6/1990 - 1/6/1990 - 1/6/1990 - 1/6/1990 - 1/6/1990 - 1/6/1990 - 1/6/1990 - 1/6/1990 - 1/6/1990 - 1/6/1990 - 1/6/1990 - 1/6/1990 - 1/6/1990 - 1/6/1990 - 1/6/1990 - 1/6/1990 - 1/6/1990 - 1/6/1990 - 1/6/1990 - 1/6/1990 - 1/6/1990 - 1/6/1990 - 1/6/1990 - 1/6/1990 - 1/6/1990 - 1/6/1990 - 1/6/1990 - 1/6/1990 - 1/6/1990 - 1/6/1990 - 1/6/1990 - 1/6/1990 - 1/6/1990 - 1/6/1990 - 1/6/1990 - 1/6/1990 - 1/6/1990 - 1/6/1990 - 1/6/1990 - 1/6/1990 - 1/6/1990 - 1/6/1990 - 1/6/1990 |
| 16-13-202-002-0000 16-02-329-019-0000 16-02-329-019-0000 16-12-320-006-0000 17-18-102-051-0000 16-13-103-010-0000 16-13-103-011-0000 16-13-103-012-0000 16-13-103-011-0000 16-13-103-011-0000 16-13-103-010-0000 16-13-103-010-0000 16-13-103-010-0000 16-13-103-010-0000 16-13-103-010-0000 16-13-103-010-0000 16-13-103-010-0000 16-13-103-010-0000 16-11-113-010-0000 16-11-113-010-0000 16-11-113-010-0000 16-11-113-010-0000 16-11-113-010-0000 16-11-113-010-0000 16-11-113-010-0000 16-11-113-010-0000 16-11-113-010-0000 16-11-113-010-0000 16-11-113-010-0000 16-11-113-010-0000 16-11-113-010-0000 16-11-113-010-0000 16-11-113-010-0000 16-11-113-010-0000 16-11-113-010-0000 16-11-113-010-0000 16-11-113-010-0000 16-11-114-010-0000 16-11-110-0000 16-11-110-0000 16-11-110-00000 16-11-110-00000 16-11-110-00000 16-11-110-00000 | 2565 W MADISON ST 854 N RIDGEWAY AVE 3035 W LAKE ST 1024 N RIDGEWAY AVE 2120 W MONROE ST 2662 W MONROE ST 2921 W MADISON ST 2921 W MADISON ST 2624 W MONROE ST 2624 W MONROE ST 2624 W MONROE ST 2905 W MADISON ST 2622 W MONROE ST 2952 W MADISON ST 2622 W MONROE ST 2007 W LAKE ST 2007 W LAKE ST 24 N CAMPBELL AVE 24 N CAMPBELL AVE 24 N CAMPBELL AVE 24 N CAMPSELL ST 214 N ALBANY AVE 2739 W GLADYS AVE 2936 W MADISON ST 519 N TROY ST 627 N AVERS AVE 2551 W LAKE ST 2339 W WARREN BLVD 2608 W ADAMS ST 2527 W LAKE ST 2528 W MAYPOLE AVE 600 N TRUMBULL AVE | Owned by City | C2-2 C1-2 RM-5 M1-2 RS-3 PD 575 RM-5 C1-2 RM-5 C1-2 RM-5 C1-2 C1-2 C1-2 C1-2 C1-2 M1-1 M1-2 RT-4 RT-4 RT-4 RT-4 PD 843 PMD 4 RS-3 RS-3 RS-3 RS-3 RS-3 RS-3 RS-3 RS-3 | 27 NEAR WEST SIDE 27 NEAR WEST SIDE 27 NEAR WEST SIDE 27 NEAR WEST SIDE 27 HUMBOLDT PARK 27 EAST GARRIELD PARK 27 EAST GARRIELD PARK 27 NEAR WEST SIDE 27 EAST GARRIELD PARK 28 TEAST GARRIELD PARK 29 EAST GARRIELD PARK 20 EAST GARRIELD PARK 20 EAST GARRIELD PARK 21 EAST GARRIELD PARK 22 EAST GARRIELD PARK 23 EAST GARRIELD PARK 24 EAST GARRIELD PARK 25 EAST GARRIELD PARK 26 EAST GARRIELD PARK 27 EAST GARRIELD PARK 28 TEAST GARRIELD PARK 29 EAST GARRIELD PARK 21 EAST GARRIELD PARK 22 EAST GARRIELD PARK 23 EAST GARRIELD PARK 24 EAST GARRIELD PARK 25 EAST GARRIELD PARK 26 EAST GARRIELD PARK 27 EAST GARRIELD PARK 28 TEAST GARRIELD PARK 29 EAST GARRIELD PARK 21 EAST GARRIELD PARK 22 EAST GARRIELD PARK 23 HUMBOLDT PARK 24 HUMBOLDT PARK 25 NEAR WEST SIDE 26 NEAR WEST SIDE 27 NEAR WEST SIDE | Partially Verified Verified Verified Unverified | 10/22/1998 - 1/6/1999 - 1/6/1999 - 1/6/1999 - 1/6/1990 - 1/6/1990 - 1/6/1990 - 1/6/1990 - 1/6/1990 - 1/6/1990 - 1/6/1990 - 1/6/1990 - 1/6/1990 - 1/6/1990 - 1/6/1990 - 1/6/1990 - 1/6/1990 - 1/6/1990 - 1/6/1990 - 1/6/1990 - 1/6/1990 - 1/6/1990 - 1/6/1990 - 1/6/1990 - 1/6/1990 - 1/6/1990 - 1/6/1990 - 1/6/1990 - 1/6/1990 - 1/6/1990 - 1/6/1990 - 1/6/1990 - 1/6/1990 - 1/6/1990 - 1/6/1990 - 1/6/1990 - 1/6/1990 - 1/6/1990 - 1/6/1990 - 1/6/1990 - 1/6/1990 - 1/6/1990 - 1/6/1990 - 1/6/1990 - 1/6/1990 - 1/6/1990 - 1/6/1990 - 1/6/1990 - 1/6/1990 - 1/6/1990 - 1/6/1990 - 1/6/1990 - 1/6/1990 - 1/6/1990 - 1/6/1990 - 1/6/1990 - 1/6/1990 - 1/6/1990 - 1/6/1990 - 1/6/1990 - 1/6/1990 - 1/6/1990 - 1/6/1990 - 1/6/1990 - 1/6/1990 - 1/6/1990 - 1/6/1990 - 1/6/1990 - 1/6/1990 - 1/6/1990 - 1/6/1990 - 1/6/1990 - 1/6/1990 - 1/6/1990 - 1/6/1990 - 1/6/1990 - 1/6/1990 - 1/6/1990 - 1/6/1990 - 1/6/1990 - 1/6/1990 - 1/6/1990 - 1/6/1990 - 1/6/1990 - 1/6/1990 - 1/6/1990 - 1/6/1990 - 1/6/1990 - 1/6/1990 - 1/6/1990 - 1/6/1990 - 1/6/1990 - 1/6/1990 - 1/6/1990 - 1/6/1990 - 1/6/1990 - 1/6/1990 - 1/6/1990 - 1/6/1990 - 1/6/1990 - 1/6/1990 - 1/6/1990 - 1/6/1990 - 1/6/1990 - 1/6/1990 - 1/6/1990 - 1/6/1990 - 1/6/1990 - 1/6/1990 - 1/6/1990 - 1/6/1990 - 1/6/1990 - 1/6/1990 - 1/6/1990 - 1/6/1990 - 1/6/1990 - 1/6/1990 - 1/6/1990 - 1/6/1990 - 1/6/1990 - 1/6/1990 - 1/6/1990 - 1/6/1990 - 1/6/1990 - 1/6/1990 - 1/6/1990 - 1/6/1990 - 1/6/1990 - 1/6/1990 - 1/6/1990 - 1/6/1990 - 1/6/1990 - 1/6/1990 - 1/6/1990 - 1/6/1990 - 1/6/1990 - 1/6/1990 - 1/6/1990 - 1/6/1990 - 1/6/1990 - 1/6/1990 - 1/6/1990 - 1/6/1990 - 1/6/1990 - 1/6/1990 - 1/6/1990 - 1/6/1990 - 1/6/1990 - 1/6/1990 - 1/6/1990 - 1/6/1990 - 1/6/1990 - 1/6/1990 - 1/6/1990 - 1/6/1990 - 1/6/1990 - 1/6/1990 - 1/6/1990 - 1/6/1990 - 1/6/1990 - 1/6/1990 - 1/6/1990 - 1/6/1990 - 1/6/1990 - 1/6/1990 - 1/6/1990 - 1/6/1990 - 1/6/1990 - 1/6/1990 - 1/6/1990 - 1/6/1990 - 1/6/1990 - 1/6/1990 - 1/6/1990 - 1/6/1990 - 1/6/1990 - 1/6/1990 - 1/6/1990 - 1/6/1990 - 1/6/1990 - 1/6/1990 - 1/6/1990 - 1/6/1990 - 1/6/1990 - 1/6/1990 - 1/6/1990 |
| 16-13-202-002-0000 16-02-329-019-0000 16-12-320-006-0000 16-12-313-036-0000 17-18-102-051-0000 16-13-103-011-0000 16-13-103-011-0000 16-13-103-011-0000 16-13-103-011-0000 16-13-201-015-0000 16-13-201-015-0000 16-13-201-016-0000 16-13-103-0000 16-13-105-001-0000 16-13-105-001-0000 16-13-105-001-0000 16-13-105-001-0000 16-13-105-001-0000 16-13-105-001-0000 16-13-105-001-0000 16-13-105-001-0000 16-13-105-001-0000 16-13-105-001-0000 16-13-209-007-0000 16-13-209-007-0000 16-13-209-0000 16-13-209-0000 16-12-16-009-0000 16-12-16-009-0000 16-12-16-16-009-0000 16-12-16-16-000000 16-12-16-16-000000 16-12-16-16-000000 16-11-21-16-000000 16-11-21-16-0000000000000000000000000000 | 2565 W MADISON ST 854 N RIDGEWAY AVE 3035 W LAKE ST 1024 N RIDGEWAY AVE 2120 W MONROE ST 2662 W MONROE ST 2921 W MADISON ST 2915 W MADISON ST 2915 W MADISON ST 2909 W MADISON ST 2624 W MONROE ST 2909 W MADISON ST 2622 W MONROE ST 2843 W LAKE ST 2957 W MADISON ST 2622 W MONROE ST 2843 W LAKE ST 2957 W MADISON ST 2007 W LAKE ST 24 N CAMPBELL AVE 2645 W WILCOX ST 214 N ALBANY AVE 2739 W GLADYS AVE 2739 W GLADYS AVE 2739 W GLADYS AVE 2739 W GLADYS ST 519 N TROY ST 627 N AVERS AVE 2551 W LAKE ST 2339 W WARREN BLVD 2608 W ADAMS ST 2527 W LAKE ST 2527 W LAKE ST 2528 W MAYPOLE AVE 600 N TRUMBULL AVE 2530 W MAYPOLE AVE 1700 W MADISON ST | Owned by City | C2-2 C1-2 RM-5 M1-2 RS-3 PD 575 RM-5 C1-2 C1-2 RM-5 C1-2 C1-2 C1-2 C1-2 C1-2 M1-1 RT-4 RT-4 C1-2 RS-3 RS-3 RS-3 RS-3 PMD 4 RT-4 PD 843 PMD 4 RS-3 | 27 NEAR WEST SIDE 27 NEAR WEST SIDE 27 NEAR WEST SIDE 27 HEAR WEST SIDE 27 HEAR WEST SIDE 27 HUMBOLDT PARK 27 EAST GARFIELD PARK 27 NEAR WEST SIDE 27 EAST GARFIELD PARK 27 EAST GARFIELD PARK 27 EAST GARFIELD PARK 27 EAST GARFIELD PARK 28 EAST GARFIELD PARK 29 EAST GARFIELD PARK 20 EAST GARFIELD PARK 21 EAST GARFIELD PARK 22 EAST GARFIELD PARK 23 EAST GARFIELD PARK 24 EAST GARFIELD PARK 25 EAST GARFIELD PARK 26 EAST GARFIELD PARK 27 EAST GARFIELD PARK 28 EAST GARFIELD PARK 29 EAST GARFIELD PARK 21 EAST GARFIELD PARK 21 EAST GARFIELD PARK 22 EAST GARFIELD PARK 23 HUMBOLDT PARK 24 HUMBOLDT PARK 25 NEAR WEST SIDE 26 EAST GARFIELD PARK 27 NEAR WEST SIDE 27 EAST GARFIELD PARK 28 NEAR WEST SIDE 29 EAST GARFIELD PARK 29 NEAR WEST SIDE 21 EAST GARFIELD PARK 21 NEAR WEST SIDE 27 NEAR WEST SIDE | Partially Verified Verified Verified Unverified | 10/22/1998 - 1/6/1999 - 1/6/1999 - 1/6/1999 - 1/6/1990 - 1/6/1990 - 1/6/1990 - 1/6/1990 - 1/6/1990 - 1/6/1990 - 1/6/1990 - 1/6/1990 - 1/6/1990 - 1/6/1990 - 1/6/1990 - 1/6/1990 - 1/6/1990 - 1/6/1990 - 1/6/1990 - 1/6/1990 - 1/6/1990 - 1/6/1990 - 1/6/1990 - 1/6/1990 - 1/6/1990 - 1/6/1990 - 1/6/1990 - 1/6/1990 - 1/6/1990 - 1/6/1990 - 1/6/1990 - 1/6/1990 - 1/6/1990 - 1/6/1990 - 1/6/1990 - 1/6/1990 - 1/6/1990 - 1/6/1990 - 1/6/1990 - 1/6/1990 - 1/6/1990 - 1/6/1990 - 1/6/1990 - 1/6/1990 - 1/6/1990 - 1/6/1990 - 1/6/1990 - 1/6/1990 - 1/6/1990 - 1/6/1990 - 1/6/1990 - 1/6/1990 - 1/6/1990 - 1/6/1990 - 1/6/1990 - 1/6/1990 - 1/6/1990 - 1/6/1990 - 1/6/1990 - 1/6/1990 - 1/6/1990 - 1/6/1990 - 1/6/1990 - 1/6/1990 - 1/6/1990 - 1/6/1990 - 1/6/1990 - 1/6/1990 - 1/6/1990 - 1/6/1990 - 1/6/1990 - 1/6/1990 - 1/6/1990 - 1/6/1990 - 1/6/1990 - 1/6/1990 - 1/6/1990 - 1/6/1990 - 1/6/1990 - 1/6/1990 - 1/6/1990 - 1/6/1990 - 1/6/1990 - 1/6/1990 - 1/6/1990 - 1/6/1990 - 1/6/1990 - 1/6/1990 - 1/6/1990 - 1/6/1990 - 1/6/1990 - 1/6/1990 - 1/6/1990 - 1/6/1990 - 1/6/1990 - 1/6/1990 - 1/6/1990 - 1/6/1990 - 1/6/1990 - 1/6/1990 - 1/6/1990 - 1/6/1990 - 1/6/1990 - 1/6/1990 - 1/6/1990 - 1/6/1990 - 1/6/1990 - 1/6/1990 - 1/6/1990 - 1/6/1990 - 1/6/1990 - 1/6/1990 - 1/6/1990 - 1/6/1990 - 1/6/1990 - 1/6/1990 - 1/6/1990 - 1/6/1990 - 1/6/1990 - 1/6/1990 - 1/6/1990 - 1/6/1990 - 1/6/1990 - 1/6/1990 - 1/6/1990 - 1/6/1990 - 1/6/1990 - 1/6/1990 - 1/6/1990 - 1/6/1990 - 1/6/1990 - 1/6/1990 - 1/6/1990 - 1/6/1990 - 1/6/1990 - 1/6/1990 - 1/6/1990 - 1/6/1990 - 1/6/1990 - 1/6/1990 - 1/6/1990 - 1/6/1990 - 1/6/1990 - 1/6/1990 - 1/6/1990 - 1/6/1990 - 1/6/1990 - 1/6/1990 - 1/6/1990 - 1/6/1990 - 1/6/1990 - 1/6/1990 - 1/6/1990 - 1/6/1990 - 1/6/1990 - 1/6/1990 - 1/6/1990 - 1/6/1990 - 1/6/1990 - 1/6/1990 - 1/6/1990 - 1/6/1990 - 1/6/1990 - 1/6/1990 - 1/6/1990 - 1/6/1990 - 1/6/1990 - 1/6/1990 - 1/6/1990 - 1/6/1990 - 1/6/1990 - 1/6/1990 - 1/6/1990 - 1/6/1990 - 1/6/1990 - 1/6/1990 - 1/6/1990 - 1/6/1990 - 1/6/1990 - 1/6/1990 - 1/6/1990 - 1/6/1990 - 1/6/1990 - 1/6/1990 - 1/6/1990 - 1/6/1990 |
| 16-13-202-002-0000 16-02-329-019-0000 16-02-313-036-0000 17-18-102-051-0000 16-13-103-011-0000 16-13-103-011-0000 16-13-103-011-0000 16-13-103-012-0000 16-13-103-014-0000 16-13-103-014-0000 16-13-201-016-0000 16-13-201-016-0000 16-13-105-001-0000 16-13-105-001-0000 16-13-105-001-0000 16-13-105-001-0000 16-13-209-007-0000 16-13-230-0000 16-13-230-0000 16-13-230-0000 16-13-230-00000 16-13-230-0000 16-13-2416-0000 16-13-2416-009-0000 16-13-2416-009-0000 16-13-2416-015-0000 16-13-2446-015-0000 16-13-2446-015-0000 16-13-2446-015-0000 16-13-2446-015-0000 16-13-2446-015-0000 16-13-2446-015-0000 16-13-2446-015-0000 16-13-245-016-016-016-016-016-016-016-016-016-016 | 2565 W MADISON ST 854 N RIDGEWAY AVE 3035 W LAKE ST 1024 N RIDGEWAY AVE 2120 W MONROE ST 2662 W MONROE ST 2951 W MADISON ST 2915 W MADISON ST 2915 W MADISON ST 2952 W MONROE ST 2999 W MADISON ST 2622 W MONROE ST 2999 W MADISON ST 2622 W MONROE ST 2843 W LAKE ST 2957 W MADISON ST 2007 W LAKE ST 24 N CAMPBELL AVE 2645 W WILCOX ST 214 N ALBANY AVE 2739 W GLADYS AVE 2739 W GLADYS AVE 2936 W MADISON ST 519 N TROY ST 627 N AVERS AVE 2551 W LAKE ST 2339 W WARREN BLVD 2608 W ADAMS ST 2527 W LAKE ST 2528 W MAPPOLE AVE 600 N TRUMBULL AVE 2530 W MAPPOLE AVE 600 N TRUMBULL AVE 2530 W MAPPOLE AVE 1700 W MADISON ST 1658 W MADISON ST | Owned by City | C2-2 C1-2 RM-5 M1-2 RS-3 PD 575 RM-5 C1-2 RM-5 C1-2 RM-5 C1-2 C1-2 C1-2 C1-2 C1-2 C1-2 RT-4 RT-4 C1-2 RS-3 PMD 4 RT-4 RS-3 PMD 4 RS-3 PMD 4 RS-3 PMD 5 RS-3 PMD 6 RS-3 PMD 6 RS-3 PMD 6 RS-3 PMD 7 RS-3 PMD 6 RS-3 PMD 7 RS-3 PMD 6 RS-3 PMD 7 RS-3 PMD 1 RS-3 RS-3 RS-3 RS-3 RS-3 RS-3 RS-3 RS-3 | 27 NEAR WEST SIDE 27 NEAR WEST SIDE 27 NEAR WEST SIDE 27 NEAR WEST SIDE 27 HUMBOLDT PARK 27 EAST GARFIELD PARK 27 NEAR WEST SIDE 28 HUMBOLDT PARK 27 NEAR WEST SIDE 28 EAST GARFIELD PARK 27 EAST GARFIELD PARK 27 EAST GARFIELD PARK 27 EAST GARFIELD PARK 27 EAST GARFIELD PARK 28 EAST GARFIELD PARK 29 EAST GARFIELD PARK 20 EAST GARFIELD PARK 21 EAST GARFIELD PARK 22 EAST GARFIELD PARK 23 EAST GARFIELD PARK 24 EAST GARFIELD PARK 25 EAST GARFIELD PARK 26 EAST GARFIELD PARK 27 EAST GARFIELD PARK 28 EAST GARFIELD PARK 29 EAST GARFIELD PARK 21 EAST GARFIELD PARK 21 EAST GARFIELD PARK 22 EAST GARFIELD PARK 23 EAST GARFIELD PARK 24 HUMBOLDT PARK 27 HUMBOLDT PARK 27 NEAR WEST SIDE | Partially Verified Verified Verified Unverified Unverif | 10/22/1998 - 1/6/1999 - 1/6/1999 - 1/6/1999 - 1/6/1990 - 1/6/1990 - 1/6/1990 - 1/6/1990 - 1/6/1990 - 1/6/1990 - 1/6/1990 - 1/6/1990 - 1/6/1990 - 1/6/1990 - 1/6/1990 - 1/6/1990 - 1/6/1990 - 1/6/1990 - 1/6/1990 - 1/6/1990 - 1/6/1990 - 1/6/1990 - 1/6/1990 - 1/6/1990 - 1/6/1990 - 1/6/1990 - 1/6/1990 - 1/6/1990 - 1/6/1990 - 1/6/1990 - 1/6/1990 - 1/6/1990 - 1/6/1990 - 1/6/1990 - 1/6/1990 - 1/6/1990 - 1/6/1990 - 1/6/1990 - 1/6/1990 - 1/6/1990 - 1/6/1990 - 1/6/1990 - 1/6/1990 - 1/6/1990 - 1/6/1990 - 1/6/1990 - 1/6/1990 - 1/6/1990 - 1/6/1990 - 1/6/1990 - 1/6/1990 - 1/6/1990 - 1/6/1990 - 1/6/1990 - 1/6/1990 - 1/6/1990 - 1/6/1990 - 1/6/1990 - 1/6/1990 - 1/6/1990 - 1/6/1990 - 1/6/1990 - 1/6/1990 - 1/6/1990 - 1/6/1990 - 1/6/1990 - 1/6/1990 - 1/6/1990 - 1/6/1990 - 1/6/1990 - 1/6/1990 - 1/6/1990 - 1/6/1990 - 1/6/1990 - 1/6/1990 - 1/6/1990 - 1/6/1990 - 1/6/1990 - 1/6/1990 - 1/6/1990 - 1/6/1990 - 1/6/1990 - 1/6/1990 - 1/6/1990 - 1/6/1990 - 1/6/1990 - 1/6/1990 - 1/6/1990 - 1/6/1990 - 1/6/1990 - 1/6/1990 - 1/6/1990 - 1/6/1990 - 1/6/1990 - 1/6/1990 - 1/6/1990 - 1/6/1990 - 1/6/1990 - 1/6/1990 - 1/6/1990 - 1/6/1990 - 1/6/1990 - 1/6/1990 - 1/6/1990 - 1/6/1990 - 1/6/1990 - 1/6/1990 - 1/6/1990 - 1/6/1990 - 1/6/1990 - 1/6/1990 - 1/6/1990 - 1/6/1990 - 1/6/1990 - 1/6/1990 - 1/6/1990 - 1/6/1990 - 1/6/1990 - 1/6/1990 - 1/6/1990 - 1/6/1990 - 1/6/1990 - 1/6/1990 - 1/6/1990 - 1/6/1990 - 1/6/1990 - 1/6/1990 - 1/6/1990 - 1/6/1990 - 1/6/1990 - 1/6/1990 - 1/6/1990 - 1/6/1990 - 1/6/1990 - 1/6/1990 - 1/6/1990 - 1/6/1990 - 1/6/1990 - 1/6/1990 - 1/6/1990 - 1/6/1990 - 1/6/1990 - 1/6/1990 - 1/6/1990 - 1/6/1990 - 1/6/1990 - 1/6/1990 - 1/6/1990 - 1/6/1990 - 1/6/1990 - 1/6/1990 - 1/6/1990 - 1/6/1990 - 1/6/1990 - 1/6/1990 - 1/6/1990 - 1/6/1990 - 1/6/1990 - 1/6/1990 - 1/6/1990 - 1/6/1990 - 1/6/1990 - 1/6/1990 - 1/6/1990 - 1/6/1990 - 1/6/1990 - 1/6/1990 - 1/6/1990 - 1/6/1990 - 1/6/1990 - 1/6/1990 - 1/6/1990 - 1/6/1990 - 1/6/1990 - 1/6/1990 - 1/6/1990 - 1/6/1990 - 1/6/1990 - 1/6/1990 - 1/6/1990 - 1/6/1990 - 1/6/1990 - 1/6/1990 - 1/6/1990 - 1/6/1990 - 1/6/1990 |
| 16-13-202-002-0000 16-02-329-019-0000 16-02-329-019-0000 16-12-320-006-0000 17-18-102-051-0000 16-13-103-010-0000 16-13-103-011-0000 16-13-103-011-0000 16-13-103-011-0000 16-13-103-011-0000 16-13-201-015-0000 16-13-201-016-0000 16-13-103-016-0000 16-13-103-016-0000 16-13-103-016-0000 16-13-103-016-0000 16-13-103-016-0000 16-13-103-016-0000 16-13-103-016-0000 16-13-103-016-0000 16-13-103-016-0000 16-13-103-016-0000 16-12-107-012-0000 16-11-113-019-0000 16-11-113-019-0000 16-112-116-010-0000 16-112-116-016-00000 16-112-116-016-00000 16-112-116-016-00000 16-112-116-016-00000 16-112-116-016-00000 16-112-116-016-00000 16-112-116-016-00000 16-112-116-016-00000 16-112-116-016-00000 16-112-116-016-00000 16-112-116-016-00000 16-112-116-016-00000 16-112-116-016-00000 16-112-116-016-00000 16-112-116-016-00000 16-112-116-016-00000 16-112-116-016-00000 16-112-117-018-00000 16-112-117-018-00000 | 2565 W MADISON ST 854 N RIDGEWAY AVE 3035 W LAKE ST 1024 N RIDGEWAY AVE 2120 W MONROE ST 2662 W MONROE ST 2921 W MADISON ST 2915 W MADISON ST 2915 W MADISON ST 2624 W MONROE ST 2939 W MADISON ST 2624 W MONROE ST 2939 W MADISON ST 2622 W MONROE ST 2843 W LAKE ST 2957 W MADISON ST 2007 W LAKE ST 24 N CAMPBELL AVE 24 N CAMPBELL AVE 24 N CAMPBELL AVE 24 N CAMPSELL ST 214 N ALBANY AVE 2739 W GLADYS AVE 2739 W GLADYS AVE 2739 W GLADYS AVE 2739 W GLADYS AVE 2739 W WAREN ST 519 N TROY ST 627 N AVERS AVE 2551 W LAKE ST 2339 W WARREN BLVD 2608 W ADAMS ST 2527 W LAKE ST 2548 W MAYPOLE AVE 600 N TRUMBULL AVE 2530 W MAYPOLE AVE 1700 W MADISON ST 1658 W MADISON ST 1151 N REOZIE AVE | Owned by City | C2-2 C1-2 RM-5 M1-2 RS-3 PD 575 RM-5 C1-2 C1-2 RM-5 M1-2 C1-2 C1-2 C1-2 M1-1 M1-2 RT-4 RT-4 RT-4 RT-4 PD 843 PMD 4 RT-4 PD 843 PMD 4 RS-3 PMD 4 RS-3 PMD 4 RS-3 RS-3 RS-3 RS-3 RS-3 RS-3 RS-3 RS-3 | 27 NEAR WEST SIDE 27 HUMBOLDT PARK 27 EAST GARFIELD PARK 27 NEAR WEST SIDE 27 EAST GARFIELD PARK 27 EAST GARFIELD PARK 27 EAST GARFIELD PARK 28 EAST GARFIELD PARK 29 EAST GARFIELD PARK 20 EAST GARFIELD PARK 21 EAST GARFIELD PARK 22 EAST GARFIELD PARK 23 EAST GARFIELD PARK 24 EAST GARFIELD PARK 25 EAST GARFIELD PARK 26 EAST GARFIELD PARK 27 EAST GARFIELD PARK 28 EAST GARFIELD PARK 29 EAST GARFIELD PARK 21 EAST GARFIELD PARK 22 EAST GARFIELD PARK 23 EAST GARFIELD PARK 24 EAST GARFIELD PARK 25 EAST GARFIELD PARK 26 EAST GARFIELD PARK 27 EAST GARFIELD PARK 28 EAST GARFIELD PARK 29 EAST GARFIELD PARK 21 HUMBOLDT PARK 27 NEAR WEST SIDE | Partially Verified Verified Verified Unverified | 10/22/1998 - 1/6/1999 - 1/6/1999 - 1/6/1999 - 1/6/1990 - 1/6/1990 - 1/6/1990 - 1/6/1990 - 1/6/1990 - 1/6/1990 - 1/6/1990 - 1/6/1990 - 1/6/1990 - 1/6/1990 - 1/6/1990 - 1/6/1990 - 1/6/1990 - 1/6/1990 - 1/6/1990 - 1/6/1990 - 1/6/1990 - 1/6/1990 - 1/6/1990 - 1/6/1990 - 1/6/1990 - 1/6/1990 - 1/6/1990 - 1/6/1990 - 1/6/1990 - 1/6/1990 - 1/6/1990 - 1/6/1990 - 1/6/1990 - 1/6/1990 - 1/6/1990 - 1/6/1990 - 1/6/1990 - 1/6/1990 - 1/6/1990 - 1/6/1990 - 1/6/1990 - 1/6/1990 - 1/6/1990 - 1/6/1990 - 1/6/1990 - 1/6/1990 - 1/6/1990 - 1/6/1990 - 1/6/1990 - 1/6/1990 - 1/6/1990 - 1/6/1990 - 1/6/1990 - 1/6/1990 - 1/6/1990 - 1/6/1990 - 1/6/1990 - 1/6/1990 - 1/6/1990 - 1/6/1990 - 1/6/1990 - 1/6/1990 - 1/6/1990 - 1/6/1990 - 1/6/1990 - 1/6/1990 - 1/6/1990 - 1/6/1990 - 1/6/1990 - 1/6/1990 - 1/6/1990 - 1/6/1990 - 1/6/1990 - 1/6/1990 - 1/6/1990 - 1/6/1990 - 1/6/1990 - 1/6/1990 - 1/6/1990 - 1/6/1990 - 1/6/1990 - 1/6/1990 - 1/6/1990 - 1/6/1990 - 1/6/1990 - 1/6/1990 - 1/6/1990 - 1/6/1990 - 1/6/1990 - 1/6/1990 - 1/6/1990 - 1/6/1990 - 1/6/1990 - 1/6/1990 - 1/6/1990 - 1/6/1990 - 1/6/1990 - 1/6/1990 - 1/6/1990 - 1/6/1990 - 1/6/1990 - 1/6/1990 - 1/6/1990 - 1/6/1990 - 1/6/1990 - 1/6/1990 - 1/6/1990 - 1/6/1990 - 1/6/1990 - 1/6/1990 - 1/6/1990 - 1/6/1990 - 1/6/1990 - 1/6/1990 - 1/6/1990 - 1/6/1990 - 1/6/1990 - 1/6/1990 - 1/6/1990 - 1/6/1990 - 1/6/1990 - 1/6/1990 - 1/6/1990 - 1/6/1990 - 1/6/1990 - 1/6/1990 - 1/6/1990 - 1/6/1990 - 1/6/1990 - 1/6/1990 - 1/6/1990 - 1/6/1990 - 1/6/1990 - 1/6/1990 - 1/6/1990 - 1/6/1990 - 1/6/1990 - 1/6/1990 - 1/6/1990 - 1/6/1990 - 1/6/1990 - 1/6/1990 - 1/6/1990 - 1/6/1990 - 1/6/1990 - 1/6/1990 - 1/6/1990 - 1/6/1990 - 1/6/1990 - 1/6/1990 - 1/6/1990 - 1/6/1990 - 1/6/1990 - 1/6/1990 - 1/6/1990 - 1/6/1990 - 1/6/1990 - 1/6/1990 - 1/6/1990 - 1/6/1990 - 1/6/1990 - 1/6/1990 - 1/6/1990 - 1/6/1990 - 1/6/1990 - 1/6/1990 - 1/6/1990 - 1/6/1990 - 1/6/1990 - 1/6/1990 - 1/6/1990 - 1/6/1990 - 1/6/1990 - 1/6/1990 - 1/6/1990 - 1/6/1990 - 1/6/1990 - 1/6/1990 - 1/6/1990 - 1/6/1990 - 1/6/1990 - 1/6/1990 - 1/6/1990 - 1/6/1990 - 1/6/1990 - 1/6/1990 |
| 16-13-202-002-0000 16-02-329-019-0000 16-02-313-036-0000 17-18-102-051-0000 16-13-103-011-0000 16-13-103-011-0000 16-13-103-011-0000 16-13-103-012-0000 16-13-103-014-0000 16-13-103-014-0000 16-13-201-016-0000 16-13-201-016-0000 16-13-105-001-0000 16-13-105-001-0000 16-13-105-001-0000 16-13-105-001-0000 16-13-209-007-0000 16-13-230-0000 16-13-230-0000 16-13-230-0000 16-13-230-00000 16-13-230-0000 16-13-2416-0000 16-13-2416-009-0000 16-13-2416-009-0000 16-13-2416-015-0000 16-13-2446-015-0000 16-13-2446-015-0000 16-13-2446-015-0000 16-13-2446-015-0000 16-13-2446-015-0000 16-13-2446-015-0000 16-13-2446-015-0000 16-13-245-016-016-016-016-016-016-016-016-016-016 | 2565 W MADISON ST 854 N RIDGEWAY AVE 3035 W LAKE ST 1024 N RIDGEWAY AVE 2120 W MONROE ST 2662 W MONROE ST 2951 W MADISON ST 2915 W MADISON ST 2915 W MADISON ST 2952 W MONROE ST 2999 W MADISON ST 2622 W MONROE ST 2999 W MADISON ST 2622 W MONROE ST 2843 W LAKE ST 2957 W MADISON ST 2007 W LAKE ST 24 N CAMPBELL AVE 2645 W WILCOX ST 214 N ALBANY AVE 2739 W GLADYS AVE 2739 W GLADYS AVE 2936 W MADISON ST 519 N TROY ST 627 N AVERS AVE 2551 W LAKE ST 2339 W WARREN BLVD 2608 W ADAMS ST 2527 W LAKE ST 2528 W MAPPOLE AVE 600 N TRUMBULL AVE 2530 W MAPPOLE AVE 600 N TRUMBULL AVE 2530 W MAPPOLE AVE 1700 W MADISON ST 1658 W MADISON ST | Owned by City | C2-2 C1-2 RM-5 M1-2 RS-3 PD 575 RM-5 C1-2 RM-5 C1-2 RM-5 C1-2 C1-2 C1-2 C1-2 C1-2 C1-2 RT-4 RT-4 C1-2 RS-3 PMD 4 RT-4 RS-3 PMD 4 RS-3 PMD 4 RS-3 PMD 5 RS-3 PMD 6 RS-3 PMD 6 RS-3 PMD 6 RS-3 PMD 7 RS-3 PMD 6 RS-3 PMD 7 RS-3 PMD 6 RS-3 PMD 7 RS-3 PMD 1 RS-3 RS-3 RS-3 RS-3 RS-3 RS-3 RS-3 RS-3 | 27 NEAR WEST SIDE 27 NEAR WEST SIDE 27 NEAR WEST SIDE 27 NEAR WEST SIDE 27 HUMBOLDT PARK 27 EAST GARFIELD PARK 27 NEAR WEST SIDE 28 HUMBOLDT PARK 27 NEAR WEST SIDE 28 EAST GARFIELD PARK 27 EAST GARFIELD PARK 27 EAST GARFIELD PARK 27 EAST GARFIELD PARK 27 EAST GARFIELD PARK 28 EAST GARFIELD PARK 29 EAST GARFIELD PARK 20 EAST GARFIELD PARK 21 EAST GARFIELD PARK 22 EAST GARFIELD PARK 23 EAST GARFIELD PARK 24 EAST GARFIELD PARK 25 EAST GARFIELD PARK 26 EAST GARFIELD PARK 27 EAST GARFIELD PARK 28 EAST GARFIELD PARK 29 EAST GARFIELD PARK 21 EAST GARFIELD PARK 21 EAST GARFIELD PARK 22 EAST GARFIELD PARK 23 EAST GARFIELD PARK 24 HUMBOLDT PARK 27 HUMBOLDT PARK 27 NEAR WEST SIDE | Partially Verified Verified Verified Unverified Unverif | 10/22/1998 - 1/6/1999 - 1/6/1999 - 1/6/1999 - 1/6/1990 - 1/6/1990 - 1/6/1990 - 1/6/1990 - 1/6/1990 - 1/6/1990 - 1/6/1990 - 1/6/1990 - 1/6/1990 - 1/6/1990 - 1/6/1990 - 1/6/1990 - 1/6/1990 - 1/6/1990 - 1/6/1990 - 1/6/1990 - 1/6/1990 - 1/6/1990 - 1/6/1990 - 1/6/1990 - 1/6/1990 - 1/6/1990 - 1/6/1990 - 1/6/1990 - 1/6/1990 - 1/6/1990 - 1/6/1990 - 1/6/1990 - 1/6/1990 - 1/6/1990 - 1/6/1990 - 1/6/1990 - 1/6/1990 - 1/6/1990 - 1/6/1990 - 1/6/1990 - 1/6/1990 - 1/6/1990 - 1/6/1990 - 1/6/1990 - 1/6/1990 - 1/6/1990 - 1/6/1990 - 1/6/1990 - 1/6/1990 - 1/6/1990 - 1/6/1990 - 1/6/1990 - 1/6/1990 - 1/6/1990 - 1/6/1990 - 1/6/1990 - 1/6/1990 - 1/6/1990 - 1/6/1990 - 1/6/1990 - 1/6/1990 - 1/6/1990 - 1/6/1990 - 1/6/1990 - 1/6/1990 - 1/6/1990 - 1/6/1990 - 1/6/1990 - 1/6/1990 - 1/6/1990 - 1/6/1990 - 1/6/1990 - 1/6/1990 - 1/6/1990 - 1/6/1990 - 1/6/1990 - 1/6/1990 - 1/6/1990 - 1/6/1990 - 1/6/1990 - 1/6/1990 - 1/6/1990 - 1/6/1990 - 1/6/1990 - 1/6/1990 - 1/6/1990 - 1/6/1990 - 1/6/1990 - 1/6/1990 - 1/6/1990 - 1/6/1990 - 1/6/1990 - 1/6/1990 - 1/6/1990 - 1/6/1990 - 1/6/1990 - 1/6/1990 - 1/6/1990 - 1/6/1990 - 1/6/1990 - 1/6/1990 - 1/6/1990 - 1/6/1990 - 1/6/1990 - 1/6/1990 - 1/6/1990 - 1/6/1990 - 1/6/1990 - 1/6/1990 - 1/6/1990 - 1/6/1990 - 1/6/1990 - 1/6/1990 - 1/6/1990 - 1/6/1990 - 1/6/1990 - 1/6/1990 - 1/6/1990 - 1/6/1990 - 1/6/1990 - 1/6/1990 - 1/6/1990 - 1/6/1990 - 1/6/1990 - 1/6/1990 - 1/6/1990 - 1/6/1990 - 1/6/1990 - 1/6/1990 - 1/6/1990 - 1/6/1990 - 1/6/1990 - 1/6/1990 - 1/6/1990 - 1/6/1990 - 1/6/1990 - 1/6/1990 - 1/6/1990 - 1/6/1990 - 1/6/1990 - 1/6/1990 - 1/6/1990 - 1/6/1990 - 1/6/1990 - 1/6/1990 - 1/6/1990 - 1/6/1990 - 1/6/1990 - 1/6/1990 - 1/6/1990 - 1/6/1990 - 1/6/1990 - 1/6/1990 - 1/6/1990 - 1/6/1990 - 1/6/1990 - 1/6/1990 - 1/6/1990 - 1/6/1990 - 1/6/1990 - 1/6/1990 - 1/6/1990 - 1/6/1990 - 1/6/1990 - 1/6/1990 - 1/6/1990 - 1/6/1990 - 1/6/1990 - 1/6/1990 - 1/6/1990 - 1/6/1990 - 1/6/1990 - 1/6/1990 - 1/6/1990 - 1/6/1990 - 1/6/1990 - 1/6/1990 - 1/6/1990 - 1/6/1990 - 1/6/1990 - 1/6/1990 - 1/6/1990 - 1/6/1990 - 1/6/1990 - 1/6/1990 - 1/6/1990 |

| 16-12-320-023-0000 17-18-115-007-0000 | | | | | | |
|-----------------------------------------------------------------------------------------------------------------------------------------------------------------------------------------------------------------------------------------------------------------------------------------------------------------------------------------------------------------------------------------------------------------------------------------------------------------------------------------------------------------------------------------------------------------------------------------------------------------------------------------------------------------------------------------------------------|--------------------------------------------------------------------------------------------------------------------------------------------------------------------------------------------------------------------------------------------------------------------------------------------------------------------------------------------------------------------------------------------------------------------------------------------------------------------------------------------------------------------------------------------------------------------------------------------------------------------------------------------------------------------------------------------------------------------------------------------------------------------------------------------------------------------------------------------------------------------------------------------------------------------------------------------------------------------------------------------------------------------------------------------------------------------------------------------------------------------------------------------------------------------------------------------------------------------------------------------------------------------------------------------------------------------------------------------------------------------------------------------------------------------------------------------------------------------------------------------------------------------------------------------------------------------------------------------------------------------------------------------------------------------------------------------------------------------------------------------------------------------------------------------------------------------------------------------------------------------------------------------------------------------------------------------------------------------------------------------------------------------------------------------------------------------------------------------------------------------------------|-----------------------------------------------------------------------------------------------------------------------------------------------------------------------------------------------------------------------------------------------------------------------------------------------------------------------------------------------------------------------------------------------------------------------------------------------------------------------------------------------------------------------------------------------------------------------------------------------------------------------------------------------------------------------------------------------------------------------------------------------------------------------------------------------------------------------------------------------------------------------------------------------------|----------------------------------------------------------------------------------------------------------------------|--------------------------------------------------------------------------------------------------------------------------------------------------------------------------------------------------------------------------------------------------------------------------------------------------------------------------------------------------------------------------------------------------------------------------------------------------------------------------------------------------------------------------------------------------------------------------------------------------------------------------------------------------------------------------------------------------------------------------------------------------------------------------------------------------------------------------------------------------------------------------------------------------------------------------------------------------------------------------------------------------------------------------------------------------------------------------------------------------------------------------------------------------------------------------------------------------------------------------------------------------------------------------------------------------------------------------------------------------------------------------------------------------------------------------------------------------------------------------------------------------------------------------------------------------------------------------------------------------------------------------------------------------------------------------------------------------------------------------------------------------------------------------------------------------------------------------------------------------------------------------------------------------------------------------------------------------------------------------------------------------------------------------------------------------------------------------------------------------------------------------------|-------------------------------------------------------------------------------------------------------------------------------------------------------------------------------------------------------------------------------------------------------------------------------------------------------------------------------------------------------------------------------------------------------------------------------------------------------------------------------------------------------------------------------------------------------------------------------------------------------------------------------------------------------|---------------------------------|
| 17-18-115-007-0000 | 3054 W WASHINGTON BLVD | Owned by City - | RT-4 | 27 EAST GARFIELD PARK | Unverified | |
| | 211 S BELL AVE | Owned by City - | RM-5 | 27 NEAR WEST SIDE | Unverified | |
| 16-11-131-020-0000 | 417 N RIDGEWAY AVE | Owned by City - | RT-4 | 27 HUMBOLDT PARK | Unverified | |
| 16-11-131-019-0000 | 419 N RIDGEWAY AVE | Owned by City - | RT-4 | 27 HUMBOLDT PARK | Unverified | - |
| 16-11-132-001-0000 | 3659 W FERDINAND ST | Owned by City - | RT-4 | 27 HUMBOLDT PARK | Partially Verified | 10/6/1980 - |
| 16-11-125-019-0000 | 3618 W FRANKLIN BLVD | Owned by City - | RM-5 | 27 HUMBOLDT PARK | Unverified | - |
| 16-11-223-031-0000 | 524 N KEDZIE AVE | Owned by City - | RT-4 | 27 HUMBOLDT PARK | Partially Verified | 9/25/1972 - |
| 16-11-209-020-0000 | 650 N ST LOUIS AVE | Owned by City - | RS-3 | 27 HUMBOLDT PARK | Unverified | |
| 16-11-114-022-0000 | 654 N RIDGEWAY AVE | Owned by City - | RT-4 | 27 HUMBOLDT PARK | Unverified | |
| 16-11-201-038-0000 | 3510 W HURON ST | Owned by City - | RS-3 | 27 HUMBOLDT PARK | Partially Verified | 6/30/1978 - |
| 16-11-201-041-0000 | 3500 W HURON ST | Owned by City - | RS-3 | 27 HUMBOLDT PARK | Partially Verified | 2/1/1982 - |
| 16-11-105-031-0000 | 720 N LAWNDALE AVE | Owned by City - | RT-4 | 27 HUMBOLDT PARK | Unverified | |
| 16-11-201-022-0000 | 742 N ST LOUIS AVE | Owned by City - | RS-3 | 27 HUMBOLDT PARK | Partially Verified | 8/18/1977 - |
| 16-11-105-005-0000 | 3713 W CHICAGO AVE | Owned by City - | B3-2 | 27 HUMBOLDT PARK | Verified | 7/2/2014 - |
| 16-11-201-044-0000 | 3511 W CHICAGO AVE | Owned by City - | B3-1 | 27 HUMBOLDT PARK | Verified | 8/1/2002 - |
| 16-11-124-027-0000 | 554 N MONTICELLO AVE | Owned by City - | RT-4 | 27 HUMBOLDT PARK | Unverified | |
| 16-11-116-018-0000 | 3658 W OHIO ST | Owned by City - | RT-4 | 27 HUMBOLDT PARK | Partially Verified | 6/7/1979 - |
| 16-11-211-022-0000 | 3418 W OHIO ST | Owned by City - | RS-3 | 27 HUMBOLDT PARK | Partially Verified | 10/2/1986 - |
| 16-11-113-023-0000 | 619 N AVERS AVE | Owned by City - | RS-3 | 27 HUMBOLDT PARK | Partially Verified | 6/12/1984 - |
| 16-11-114-011-0000 | 625 N HAMLIN AVE | Owned by City - | RT-4 | 27 HUMBOLDT PARK | Unverified | _ |
| 16-12-111-011-0000 | 428 N WHIPPLE ST | Owned by City - | C1-2 | 27 HUMBOLDT PARK | Unverified | _ |
| 17-17-102-008-0000 | 1431 W MADISON ST | Owned by City Y | C2-2 | 27 NEAR WEST SIDE | Partially Verified | _ |
| 17-17-102-007-0000 | 1447 W MADISON ST | Owned by City Y | C2-2 | 27 NEAR WEST SIDE | Partially Verified | - |
| 17-17-102-029-0000 | 1446 W MONROE ST | Owned by City Y | C2-2 | 27 NEAR WEST SIDE | Partially Verified | |
| 16-12-421-064-0000 | 2755 W WASHINGTON BLVD | Owned by City - | RT-4 | 27 EAST GARFIELD PARK | Verified | 3/4/1999 - |
| 16-02-329-005-0000 | 847 N HAMLIN AVE | Owned by City - | RS-3 | 27 HUMBOLDT PARK | Unverified | _ |
| 16-02-330-044-0000 | 3700 W CHICAGO AVE | Owned by City - | B3-2 | 27 HUMBOLDT PARK | Unverified | _ |
| 16-02-425-014-0000 | 3343 W IOWA ST | Owned by City - | RS-3 | 27 HUMBOLDT PARK | Unverified | _ |
| 16-02-420-038-0000 | 3522 W CHICAGO AVE | Owned by City - | B3-1 | 27 HUMBOLDT PARK | Verified | 3/9/2001 - |
| 17-07-323-026-0000 | 2054 W WASHINGTON BLVD | Owned by City - | RT-4 | 27 NEAR WEST SIDE | Unverified | - |
| 16-02-306-038-0000 | 1130 N MONTICELLO AVE | Owned by City - | RS-3 | 27 HUMBOLDT PARK | Unverified | _ |
| 16-02-313-037-0000 | 1020 N RIDGEWAY AVE | Owned by City - | RS-3 | 27 HUMBOLDT PARK | Unverified | _ |
| 16-12-326-058-0000 | 2957 W WASHINGTON BLVD | Owned by City - | RT-4 | 27 EAST GARFIELD PARK | Partially Verified | _ |
| 16-13-201-006-0000 | 2627 W MADISON ST | Owned by City - | RM-5 | 27 EAST GARFIELD PARK | Unverified | _ |
| 16-13-201-012-0000 | 2630 W MONROE ST | Owned by City - | RM-5 | 27 EAST GARFIELD PARK | Unverified | - |
| 16-13-201-013-0000 | 2628 W MONROE ST | Owned by City - | RM-5 | 27 EAST GARFIELD PARK | Unverified | |
| 16-12-427-019-0000 | 2523 W WARREN BLVD | Owned by City - | RT-4 | 27 NEAR WEST SIDE | Unverified | _ |
| 16-13-201-017-0000 | 2620 W MONROE ST | Owned by City - | RM-5 | 27 EAST GARFIELD PARK | Unverified | |
| 16-13-201-019-0000 | 2606 W MONROE ST | Owned by City - | RM-5 | 27 EAST GARFIELD PARK | Unverified | |
| 16-12-320-001-0000 | 133 N ALBANY AVE | Owned by City - | M1-2 | 27 EAST GARFIELD PARK | Partially Verified | 5/6/1999 - |
| 16-12-320-005-0000 | 3041 W LAKE ST | Owned by City - | M1-2 | 27 EAST GARFIELD PARK | Verified | 1/6/1999 - |
| 16-13-104-005-0000 | 33 S SACRAMENTO BLVD | Owned by City - | RT-4 | 27 EAST GARFIELD PARK | Unverified | 1,0,1555 |
| 16-13-203-005-0000 | 2445 W MADISON ST | Owned by City - | B3-3 | 27 NEAR WEST SIDE | Unverified | |
| 16-12-419-008-0000 | 2561 W MAYPOLE AVE | Owned by City - | M1-1 | 27 NEAR WEST SIDE | Unverified | |
| 16-13-209-008-0000 | 2643 W WILCOX ST | Owned by City - | M1-2 | 27 EAST GARFIELD PARK | Unverified | |
| 16-13-123-031-0000 | 2840 W VAN BUREN ST | Owned by City - | C1-3 | 27 EAST GARFIELD PARK | Verified | 10/11/1991 - |
| 16-13-209-035-0000 | 2618 W ADAMS ST | | M1-2 | 27 EAST GARFIELD PARK | Unverified | 10/11/1991 |
| | 220 N ALBANY AVE | Owned by City - Owned by City - | RT-4 | 27 EAST GARFIELD PARK | Unverified | |
| 16-12-312-029-0000 16-13-132-027-0000 | 2822 W HARRISON ST | Owned by City - | C1-2 | 27 EAST GARFIELD PARK 27 EAST GARFIELD PARK | Unverified | - |
| | | | | | | |
| 16-12-416-029-0000 16-12-416-030-0000 | 2560 W MAYPOLE AVE 2558 W MAYPOLE AVE | | PMD 4 PMD 4 | 27 NEAR WEST SIDE 27 NEAR WEST SIDE | Unverified | 8/27/1976 - |
| | | Owned by City - | | | Partially Verified | 8/27/1970 - |
| 16-12-416-031-0000 | 2556 W MAYPOLE AVE | Owned by City - | PMD 4 | 27 NEAR WEST SIDE | Unverified | - |
| 16-12-416-014-0000 | 2531 W LAKE ST | Owned by City - | PMD 4 | 27 NEAR WEST SIDE | Unverified | - |
| 16-12-416-021-0000 | 2511 W LAKE ST | Owned by city | PMD 4 | 27 NEAR WEST SIDE | Unverified | - |
| 16-12-416-022-0000 | 2509 W LAKE ST | Owned by City - | PMD 4 | 27 NEAR WEST SIDE | Unverified | - |
| 16-12-329-039-0000 | 3016 W MADISON ST | Owned by City - | B3-2 | 27 EAST GARFIELD PARK | Unverified | |
| 16-12-331-035-0000 | 2830 W MADISON ST | Owned by City - | C1-2 | 27 EAST GARFIELD PARK | Unverified | - |
| 16-13-216-010-0000 | 2735 W JACKSON BLVD | Owned by City - | RT-4 | 27 EAST GARFIELD PARK | Partially Verified | 6/11/1980 - |
| 16-11-124-040-0000 | 518 N MONTICELLO AVE | Owned by City - | RT-4 | 27 HUMBOLDT PARK | Unverified | |
| 16-11-131-016-0000 | 427 N RIDGEWAY AVE | Owned by City - | RT-4 | 27 HUMBOLDT PARK | Verified | 3/2/2001 - |
| 16-11-216-010-0000 | 519 N CENTRAL PARK AVE | Owned by City - | RT-4 | 27 HUMBOLDT PARK | Unverified | - |
| 16-11-225-004-0000 | 3501 W FRANKLIN BLVD | Owned by City - | RM-5 | 27 HUMBOLDT PARK | Unverified | |
| 16-11-226-001-0000 | 3459 W FRANKLIN BLVD | Owned by City - | RM-5 | 27 HUMBOLDT PARK | Unverified | |
| 16-12-416-041-0000 | 2528 W MAYPOLE AVE | Owned by City - | PMD 4 | 27 NEAR WEST SIDE | Unverified | |
| 17-18-101-022-0000 | 12 S LEAVITT ST | Owned by City - | B3-3 | 27 NEAR WEST SIDE | Unverified | - |
| 16-12-317-008-0000 | 3139 W LAKE ST | Owned by City - | C3-1 | 27 EAST GARFIELD PARK | | |
| 17-18-107-008-0000 | 2245 W MONROE ST | | | | Unverified | |
| | | Owned by City - | RM-5 | 27 NEAR WEST SIDE | Unverified | - |
| 17-18-107-010-0000 | 2241 W MONROE ST | Owned by City - | RM-5 | 27 NEAR WEST SIDE 27 NEAR WEST SIDE | Unverified Unverified | - |
| 17-18-107-027-0000 | 2241 W MONROE ST 2244 W ADAMS ST | Owned by City - Owned by City - | RM-5 RM-5 | 27 NEAR WEST SIDE 27 NEAR WEST SIDE 27 NEAR WEST SIDE | Unverified Unverified Verified | 7/18/1974 - |
| 17-18-107-027-0000 16-11-210-006-0000 | 2241 W MONROE ST 2244 W ADAMS ST 641 N ST LOUIS AVE | Owned by City - Owned by City - Owned by City - | RM-5 RM-5 RS-3 | 27 NEAR WEST SIDE 27 NEAR WEST SIDE 27 NEAR WEST SIDE 27 HUMBOLDT PARK | Unverified Unverified Verified Verified | 7/18/1974 - 8/11/2003 - |
| 17-18-107-027-0000 16-11-210-006-0000 16-11-124-020-0000 | 2241 W MONROE ST 2244 W ADAMS ST 641 N ST LOUIS AVE 515 N LAWNDALE AVE | Owned by City - Owned by City - Owned by City - Owned by City - | RM-5 RM-5 RS-3 RT-4 | 27 NEAR WEST SIDE 27 NEAR WEST SIDE 27 NEAR WEST SIDE 27 HUMBOLDT PARK 27 HUMBOLDT PARK | Unverified Unverified Verified Verified Unverified | |
| 17-18-107-027-0000 16-11-210-006-0000 16-11-124-020-0000 16-11-131-038-0000 | 2241 W MONROE ST 2244 W ADAMS ST 641 N ST LOUIS AVE 515 N LAWNDALE AVE 430 N LAWNDALE AVE | Owned by City - | RM-5 RM-5 RS-3 RT-4 RT-4 | 27 NEAR WEST SIDE 27 NEAR WEST SIDE 27 NEAR WEST SIDE 27 HUMBOLDT PARK 27 HUMBOLDT PARK 27 HUMBOLDT PARK | Unverified Unverified Verified Verified Unverified Unverified | |
| 17-18-107-027-0000 16-11-210-006-0000 16-11-124-020-0000 16-11-131-038-0000 16-11-131-033-0000 | 2241 W MONROE ST 2244 W ADAMS ST 641 N ST LOUIS AVE 515 N LAWNDALE AVE 430 N LAWNDALE AVE 444 N LAWNDALE AVE | Owned by City - | RM-5 RM-5 RS-3 RT-4 RT-4 RT-4 | 27 NEAR WEST SIDE 27 NEAR WEST SIDE 27 NEAR WEST SIDE 27 HUMBOLDT PARK | Unverified Unverified Verified Verified Unverified Unverified Unverified | 8/11/2003 - - |
| 17-18-107-027-0000 16-11-210-006-0000 16-11-124-020-0000 16-11-131-038-0000 16-11-131-038-0000 16-11-124-016-0000 | 2241 W MONROE ST 2244 W ADAMS ST 641 N ST LOUIS AVE 515 N LAWNDALE AVE 430 N LAWNDALE AVE 444 N LAWNDALE AVE 525 N LAWNDALE AVE | Owned by City - | RM-5 RM-5 RS-3 RT-4 RT-4 RT-4 | 27 NEAR WEST SIDE 27 NEAR WEST SIDE 27 NEAR WEST SIDE 27 HUMBOLDT PARK | Unverified Unverified Verified Verified Unverified Unverified Unverified Partially Verified | 8/11/2003 - 9/26/1973 - |
| 17-18-107-027-0000 16-11-210-006-0000 16-11-124-020-0000 16-11-131-038-0000 16-11-131-038-0000 16-11-124-016-0000 16-11-121-001-0000 | 2241 W MONROE ST 2244 W ADAMS ST 641 N ST LOUIS AVE 515 N LAWNDALE AVE 430 N LAWNDALE AVE 444 N LAWNDALE AVE 525 N LAWNDALE AVE 555 N AVERS AVE | Owned by City | RM-5 RM-5 RS-3 RT-4 RT-4 RT-4 RT-4 RS-3 | 27 NEAR WEST SIDE 27 NEAR WEST SIDE 27 NEAR WEST SIDE 27 HUMBOLDT PARK | Unverified Unverified Verified Verified Unverified Unverified Unverified Partially Verified Partially Verified | 8/11/2003 - - |
| 17-18-107-027-0000 16-11-210-006-0000 16-11-124-020-0000 16-11-131-038-0000 16-11-131-038-0000 16-11-124-016-00000 16-11-121-001-00000 16-11-103-032-0000 | 2241 W MONROE ST 2244 W ADAMS ST 641 N ST LOUIS AVE 515 N LAWNDALE AVE 430 N LAWNDALE AVE 444 N LAWNDALE AVE 525 N LAWNDALE AVE 555 N LAWNDALE AVE 575 N LAWNDALE AVE 575 N AVERS AVE 575 N AVERS AVE 575 N AVERS AVE | Owned by City - | RM-5 RM-5 RS-3 RT-4 RT-4 RT-4 RT-4 RS-3 RT-4 | 27 NEAR WEST SIDE 27 NEAR WEST SIDE 27 NEAR WEST SIDE 27 HUMBOLDT PARK | Unverified Unverified Verified Verified Unverified Unverified Unverified Partially Verified Partially Verified Unverified | 8/11/2003 - 9/26/1973 - |
| 17-18-107-027-0000 16-11-210-006-0000 16-11-124-020-0000 16-11-131-038-0000 16-11-131-033-0000 16-11-124-016-0000 16-11-121-001-0000 16-11-103-032-0000 16-11-103-032-0000 | 2241 W MONROE ST 2244 W ADAMS ST 641 N ST LOUIS AVE 515 N LAWNDALE AVE 430 N LAWNDALE AVE 444 N LAWNDALE AVE 525 N LAWNDALE AVE 525 N AVERS AVE 714 N HAMLIN AVE 740 N HAMLIN AVE | Owned by City | RM-5 RM-5 RS-3 RT-4 RT-4 RT-4 RT-4 RS-3 RT-4 | 27 NEAR WEST SIDE 27 NEAR WEST SIDE 27 NEAR WEST SIDE 27 HUMBOLDT PARK | Unverified Unverified Verified Verified Unverified Unverified Unverified Partially Verified Partially Verified Unverified Unverified Unverified Unverified Unverified | 8/11/2003 - 9/26/1973 - |
| 17-18-107-027-0000 16-11-210-006-0000 16-11-124-020-0000 16-11-131-038-0000 16-11-131-038-0000 16-11-131-038-0000 16-11-121-001-0000 16-11-103-032-0000 16-11-103-032-0000 16-11-102-005-0000 | 2241 W MONROE ST 2244 W ADAMS ST 641 N ST LOUIS AVE 515 N LAWNDALE AVE 430 N LAWNDALE AVE 444 N LAWNDALE AVE 525 N LAWNDALE AVE 525 N LAWNDALE AVE 525 N AVERS AVE 714 N HAMLIN AVE 3825 W CHICAGO AVE | Owned by City | RM-5 RM-5 RS-3 RT-4 RT-4 RT-4 RS-3 RT-4 RT-4 B3-2 | 27 NEAR WEST SIDE 27 NEAR WEST SIDE 27 NEAR WEST SIDE 27 HUMBOLDT PARK | Unverified Unverified Verified Verified Verified Unverified Unverified Unverified Unverified Partially Verified Partially Verified Unverified Unverified Unverified Unverified | 8/11/2003 |
| 17-18-107-027-0000 16-11-210-006-0000 16-11-124-020-0000 16-11-131-038-0000 16-11-131-038-0000 16-11-124-016-0000 16-11-121-001-0000 16-11-103-032-0000 16-11-103-023-0000 16-11-103-005-0000 16-11-217-013-0000 | 2241 W MONROE ST 2244 W ADAMS ST 641 N ST LOUIS AVE 515 N LAWNDALE AVE 430 N LAWNDALE AVE 444 N LAWNDALE AVE 525 N LAWNDALE AVE 525 N LAWNDALE AVE 540 N LAWNDALE AVE 540 N AVERS AVE 740 N HAMLIN AVE 3825 W CHICAGO AVE 548 N ST LOUIS AVE | Owned by City - | RM-5 RM-5 RS-3 RT-4 RT-4 RT-4 RS-3 RT-4 B3-2 RT-4 | 27 NEAR WEST SIDE 27 NEAR WEST SIDE 27 NEAR WEST SIDE 27 HUMBOLDT PARK | Unverified Unverified Verified Verified Unverified Unverified Unverified Unverified Partially Verified Unverified Unverified Unverified Unverified Unverified Partially Verified Partially Verified | 8/11/2003 9/26/1973 - 8/24/1979 |
| 17-18-107-027-0000 16-11-210-006-0000 16-11-124-020-0000 16-11-131-038-0000 16-11-131-033-0000 16-11-124-016-0000 16-11-121-001-0000 16-11-103-032-0000 16-11-103-032-0000 16-11-103-012-005-0000 16-11-1218-001-0000 | 2241 W MONROE ST 2244 W ADAMS ST 641 N ST LOUIS AVE 515 N LAWNDALE AVE 430 N LAWNDALE AVE 444 N LAWNDALE AVE 525 N LAWNDALE AVE 525 N AVERS AVE 744 N HAMLIN AVE 740 N HAMLIN AVE 3825 W CHICAGO AVE 548 N ST LOUIS AVE 545 N ST LOUIS AVE | Owned by City | RM-5 RM-5 RS-3 RT-4 RT-4 RT-4 RT-4 RS-3 RT-4 B3-2 RT-4 | 27 NEAR WEST SIDE 27 NEAR WEST SIDE 27 NEAR WEST SIDE 27 HUMBOLDT PARK | Unverified Unverified Verified Verified Unverified Unverified Unverified Partially Verified Unverified Unverified Unverified Unverified Unverified Unverified Partially Verified Partially Verified Partially Verified | 8/11/2003 |
| 17-18-107-027-0000 16-11-210-006-0000 16-11-1214-020-0000 16-11-131-038-0000 16-11-131-038-0000 16-11-131-038-0000 16-11-121-001-0000 16-11-103-032-0000 16-11-103-032-0000 16-11-102-005-0000 16-11-11-1218-001-0000 16-11-11-118-001-0000 16-11-118-001-0000 | 2241 W MONROE ST 2244 W ADAMS ST 641 N ST LOUIS AVE 515 N LAWNDALE AVE 430 N LAWNDALE AVE 444 N LAWNDALE AVE 525 N LAWNDALE AVE 525 N LAWNDALE AVE 555 N AVERS AVE 714 N HAMLIN AVE 740 N HAMLIN AVE 3825 W CHICAGO AVE 548 N ST LOUIS AVE 545 N ST LOUIS AVE 3650 W OHIO ST | Owned by City | RM-5 RM-5 RS-3 RT-4 RT-4 RT-4 RS-3 RT-4 RT-4 B3-2 RT-4 RT-4 RT-4 | 27 NEAR WEST SIDE 27 NEAR WEST SIDE 27 NEAR WEST SIDE 27 HUMBOLDT PARK | Unverified Unverified Verified Verified Verified Unverified | 8/11/2003 9/26/1973 - 8/24/1979 |
| 17-18-107-027-0000 16-11-210-006-0000 16-11-131-038-0000 16-11-131-038-0000 16-11-131-038-0000 16-11-124-016-0000 16-11-124-010-0000 16-11-103-032-0000 16-11-103-023-0000 16-11-218-001-0000 16-11-218-001-0000 16-11-218-001-0000 16-11-113-036-0000 | 2241 W MONROE ST 2244 W ADAMS ST 641 N ST LOUIS AVE 515 N LAWNDALE AVE 430 N LAWNDALE AVE 444 N LAWNDALE AVE 525 N LAWNDALE AVE 525 N LAWNDALE AVE 525 N LAWNDALE AVE 544 N AWRLIN AVE 740 N HAMLIN AVE 3825 W CHICAGO AVE 548 N ST LOUIS AVE 545 N ST LOUIS AVE 5460 W OHIO ST 616 N HAMLIN AVE | Owned by City | RM-5 RM-5 RS-3 RT-4 RT-4 RT-4 RS-3 RT-4 B3-2 RT-4 RT-4 RT-4 | 27 NEAR WEST SIDE 27 NEAR WEST SIDE 27 NEAR WEST SIDE 27 HUMBOLDT PARK | Unverified Unverified Verified Verified Unverified Unverified Unverified Unverified Unverified Partially Verified Unverified Unverified Unverified Unverified Partially Verified Partially Verified Verified Unverified Unverified Unverified Unverified Unverified | 8/11/2003 9/26/1973 - 8/24/1979 |
| 17-18-107-027-0000 16-11-210-006-0000 16-11-124-020-0000 16-11-131-038-0000 16-11-131-033-0000 16-11-124-016-0000 16-11-103-032-0000 16-11-103-032-0000 16-11-103-032-0000 16-11-217-013-0000 16-11-217-013-0000 16-11-218-001-0000 16-11-116-022-0000 16-11-113-036-0000 16-11-113-036-0000 16-11-111-014-0000 | 2241 W MONROE ST 2244 W ADAMS ST 641 N ST LOUIS AVE 515 N LAWNDALE AVE 430 N LAWNDALE AVE 441 N LAWNDALE AVE 525 N LAWNDALE AVE 525 N AVERS AVE 741 N HAMLIN AVE 740 N HAMLIN AVE 3825 W CHICAGO AVE 548 N ST LOUIS AVE 545 N ST LOUIS AVE 565 N V OHIO ST 616 N HAMLIN AVE 426 N WHIPPLE ST | Owned by City | RM-5 RM-5 RS-3 RT-4 RT-4 RT-4 RS-3 RT-4 RT-4 B3-2 RT-4 RT-4 RT-4 RT-4 | 27 NEAR WEST SIDE 27 NEAR WEST SIDE 27 NEAR WEST SIDE 27 HUMBOLDT PARK | Unverified Unverified Verified Verified Unverified | 8/11/2003 9/26/1973 - 8/24/1979 |
| 17-18-107-027-0000 16-11-124-000000 16-11-124-000000 16-11-131-038-0000 16-11-131-038-0000 16-11-131-038-0000 16-11-121-001-0000 16-11-103-032-0000 16-11-103-032-0000 16-11-102-005-0000 16-11-101-0000 16-11-11-101-0000 16-11-11-11-11-11-11-11-11-11-11-11-11-1 | 2241 W MONROE ST 2244 W ADAMS ST 641 N ST LOUIS AVE 515 N LAWNDALE AVE 430 N LAWNDALE AVE 444 N LAWNDALE AVE 525 N LAWNDALE AVE 525 N LAWNDALE AVE 555 N AVERS AVE 714 N HAMLIN AVE 740 N HAMLIN AVE 3825 W CHICAGO AVE 548 N ST LOUIS AVE 3650 W OHIO ST 616 N HAMLIN AVE 426 N WHIPPLE ST 2824 W PHILTON ST | Owned by City | RM-5 RM-5 RF-3 RT-4 RT-4 RT-4 RT-4 RT-4 B3-2 RT-4 RT-4 RT-4 RT-4 RT-4 RT-4 | 27 NEAR WEST SIDE 27 NEAR WEST SIDE 27 NEAR WEST SIDE 27 HUMBOLDT PARK | Unverified Unverified Verified Verified Verified Unverified | 8/11/2003 |
| 17-18-107-027-0000 16-11-210-006-0000 16-11-124-020-0000 16-11-131-038-0000 16-11-131-038-0000 16-11-124-016-0000 16-11-124-016-0000 16-11-103-032-0000 16-11-103-023-0000 16-11-218-001-00000 16-11-218-001-00000 16-11-218-001-00000 16-11-218-001-00000 16-11-113-036-00000 16-11-113-036-00000 16-11-113-036-00000 16-11-111-014-000000 16-11-218-001-0000000000000000000000000000 | 2241 W MONROE ST 2244 W ADAMS ST 641 N ST LOUIS AVE 515 N LAWNDALE AVE 430 N LAWNDALE AVE 440 N LAWNDALE AVE 525 N LAWNDALE AVE 525 N LAWNDALE AVE 525 N AVERS AVE 740 N HAMLIN AVE 3825 W CHICAGO AVE 548 N ST LOUIS AVE 545 N ST LOUIS AVE 545 N ST LOUIS AVE 546 N ST LOUIS AVE 547 N ST LOUIS AVE 548 N ST LOUIS AVE 548 N ST LOUIS AVE 548 N ST LOUIS AVE 549 N ST LOUIS AVE 549 N ST LOUIS AVE 549 N ST LOUIS AVE 5410 N ST LOUIS AVE | Owned by City | RM-5 RM-5 RS-3 RT-4 RT-4 RT-4 RT-4 RT-4 RT-4 RT-4 RT-4 | 27 NEAR WEST SIDE 27 NEAR WEST SIDE 27 NEAR WEST SIDE 27 HUMBOLDT PARK 27 | Unverified Unverified Verified Verified Unverified Partially Verified Partially Verified Verified Unverified | 8/11/2003 9/26/1973 - 8/24/1979 |
| 17-18-107-027-0000 16-11-210-000-00000 16-11-124-020-0000 16-11-131-038-0000 16-11-131-033-0000 16-11-124-016-0000 16-11-103-032-0000 16-11-103-032-0000 16-11-103-032-0000 16-11-217-013-0000 16-11-217-013-0000 16-11-218-001-0000 16-11-116-022-0000 16-11-113-036-0000 16-12-111-014-0000 16-12-111-014-0000 16-12-111-014-0000 16-12-111-014-0000 16-12-111-014-0000 17-17-102-020-0000 17-17-102-026-0000 | 2241 W MONROE ST 2244 W ADAMS ST 641 N ST LOUIS AVE 515 N LAWNDALE AVE 430 N LAWNDALE AVE 441 N LAWNDALE AVE 525 N LAWNDALE AVE 525 N AVERS AVE 741 N HAMLIN AVE 740 N HAMLIN AVE 3825 W CHICAGO AVE 548 N ST LOUIS AVE 545 N ST LOUIS AVE 5650 W OHIO ST 616 N HAMLIN AVE 426 N WHIPPLE ST 2824 W FULTON ST 17 S LAFLIN ST 1456 W MONROE ST | Owned by City | RM-5 RM-5 RS-3 RT-4 RT-4 RT-4 RT-4 RT-4 RT-4 RT-4 RT-4 | 27 NEAR WEST SIDE 27 NEAR WEST SIDE 27 NEAR WEST SIDE 27 NEAR WEST SIDE 27 HUMBOLDT PARK 28 HUMBOLDT PARK 29 HUMBOLDT PARK 21 HUMBOLDT PARK 21 HUMBOLDT PARK 22 HUMBOLDT PARK 23 HUMBOLDT PARK 24 HUMBOLDT PARK 25 HUMBOLDT PARK 26 HUMBOLDT PARK 27 HUMBOLDT PARK 27 HUMBOLDT PARK 27 HUMBOLDT PARK 28 HUMBOLDT PARK 29 HUMBOLDT PARK 21 HUMBOLDT PARK 21 HUMBOLDT PARK 21 HUMBOLDT PARK 22 HUMBOLDT PARK 23 HUMBOLDT PARK 24 HUMBOLDT PARK 25 HUMBOLDT PARK 26 HUMBOLDT PARK 27 HUMBOLDT PARK 28 HUMBOLDT PARK 29 HUMBOLDT PARK 29 HUMBOLDT PARK 21 HUMBOLDT PARK 22 HUMBOLDT PARK 23 HUMBOLDT PARK 24 HUMBOLDT PARK 25 HUMBOLDT PARK 26 HUMBOLDT PARK 27 HUMBOLDT PARK 27 HUMBOLDT PARK 27 HUMBOLDT PARK 27 HUMBOLDT PARK 28 HUMBOLDT PARK 29 HUMBOLDT PARK 29 HUMBOLDT PARK 21 | Unverified Unverified Verified Verified Verified Unverified Partially Verified Partially Verified | 8/11/2003 |
| 17-18-107-027-0000 16-11-124-020-0000 16-11-124-020-0000 16-11-131-038-0000 16-11-131-038-0000 16-11-131-038-0000 16-11-121-001-0000 16-11-103-032-0000 16-11-103-032-0000 16-11-102-005-0000 16-11-101-0000 16-11-11-101-0000 16-11-11-11-0000 16-11-11-11-0000 16-11-11-11-00000 16-11-11-11-00000 16-11-11-11-00000 16-11-11-11-00000 16-11-11-11-00000 16-11-11-11-000000 17-17-102-0000000 17-17-102-020-00000 17-17-102-026-00000 17-17-102-045-00000 | 2241 W MONROE ST 2244 W ADAMS ST 641 N ST LOUIS AVE 515 N LAWNDALE AVE 430 N LAWNDALE AVE 444 N LAWNDALE AVE 525 N LAWNDALE AVE 525 N LAWNDALE AVE 525 N AVEN AVE 740 N HAMLIN AVE 740 N HAMLIN AVE 545 N ST LOUIS AVE 545 N ST LOUIS AVE 546 N ST LOUIS AVE 426 N WHIPPLE ST 2824 W FULTON ST 175 LAFLIN ST 1456 W MONROE ST 1426 W MONROE ST | Owned by City - | RM-5 RM-5 RS-3 RT-4 RT-4 RT-4 RT-4 RT-4 RT-4 RT-4 RT-4 | 27 NEAR WEST SIDE 27 NEAR WEST SIDE 27 NEAR WEST SIDE 27 HUMBOLDT PARK 27 NEAR WEST SIDE 27 NEAR WEST SIDE 27 NEAR WEST SIDE | Unverified Unverified Verified Verified Verified Unverified Partially Verified Unverified Unverified Unverified Unverified Unverified Unverified Partially Verified Partially Verified Partially Verified Partially Verified | 8/11/2003 |
| 17-18-107-027-0000 16-11-210-006-0000 16-11-124-020-0000 16-11-131-038-0000 16-11-131-038-0000 16-11-121-001-0000 16-11-121-001-0000 16-11-103-032-0000 16-11-103-032-0000 16-11-103-005-0000 16-11-103-005-0000 16-11-218-001-0000 16-11-218-001-0000 16-11-218-001-0000 16-11-1103-05-0000 16-11-1101-0000 16-11-1101-0000 16-11-1101-0000 17-17-102-040-0000 17-17-102-045-0000 17-17-102-045-0000 17-17-102-045-0000 17-17-102-046-0000 | 2241 W MONROE ST 2244 W ADAMS ST 641 N ST LOUIS AVE 515 N LAWNDALE AVE 430 N LAWNDALE AVE 443 N LAWNDALE AVE 525 N LAWNDALE AVE 525 N LAWNDALE AVE 535 N AVERS AVE 740 N HAMLIN AVE 3825 W CHICAGO AVE 548 N ST LOUIS AVE 545 N ST LOUIS AVE 546 N ST LOUIS AVE 547 N ST LOUIS AVE 548 N ST LOUIS AVE 548 N ST LOUIS AVE 548 N ST LOUIS AVE 549 N ST LOUIS AVE 549 N ST LOUIS AVE 5410 N ST LOUIS AVE 545 N ST LOUIS AVE 546 N WHIPPLE ST 1828 W FULTON ST 175 LAFLIN ST 1456 W MONROE ST 1426 W MONROE ST 1424 W MONROE ST | Owned by City | RM-5 RM-5 RS-3 RT-4 RT-4 RT-4 RT-4 RT-4 RT-4 RT-4 RT-4 | 27 NEAR WEST SIDE 27 NEAR WEST SIDE 27 NEAR WEST SIDE 27 HUMBOLDT PARK 27 NEAR WEST SIDE | Unverified Unverified Verified Verified Unverified Partially Verified Partially Verified Partially Verified Unverified Unverified Unverified Unverified Partially Verified Partially Verified Partially Verified Partially Verified Partially Verified | 8/11/2003 |
| 17-18-107-027-0000 16-11-210-000-00000 16-11-124-020-0000 16-11-131-038-0000 16-11-131-038-0000 16-11-131-030-0000 16-11-121-001-0000 16-11-103-032-0000 16-11-103-032-0000 16-11-103-032-0000 16-11-1103-032-0000 16-11-116-005-0000 16-11-116-022-0000 16-11-116-022-0000 16-11-111-014-0000 16-12-307-025-0000 17-17-102-045-0000 17-17-102-045-0000 17-17-102-045-0000 17-17-102-045-0000 17-17-102-045-0000 17-17-102-045-0000 17-17-102-045-0000 17-17-102-045-0000 17-17-102-045-0000 | 2241 W MONROE ST 2244 W ADAMS ST 641 N ST LOUIS AVE 515 N LAWNDALE AVE 430 N LAWNDALE AVE 444 N LAWNDALE AVE 525 N LAWNDALE AVE 525 N AVERS AVE 744 N HAMLIN AVE 740 N HAMLIN AVE 3825 W CHICAGO AVE 548 N ST LOUIS AVE 545 N ST LOUIS AVE 5650 W OHIO ST 616 N HAMLIN AVE 426 N WHIPPLE ST 2824 W FULTON ST 175 LAFLIN ST 1426 W MONROE ST 1426 W MONROE ST 1424 W MONROE ST 195 LAFLIN ST | Owned by City | RM-5 RM-5 RS-3 RT-4 RT-4 RT-4 RT-4 RT-4 RT-4 RT-4 RT-4 | 27 NEAR WEST SIDE 27 NEAR WEST SIDE 27 NEAR WEST SIDE 27 NEAR WEST SIDE 27 HUMBOLDT PARK 28 HUMBOLDT PARK 29 HUMBOLDT PARK 21 HUMBOLDT PARK 21 HUMBOLDT PARK 22 NEAR WEST SIDE 27 NEAR WEST SIDE | Unverified Unverified Verified Verified Verified Unverified Partially Verified | 8/11/2003 |
| 17-18-107-027-0000 16-11-121-0000-00000 16-11-121-00000 16-11-131-038-0000 16-11-131-038-0000 16-11-131-038-0000 16-11-131-038-0000 16-11-121-001-0000 16-11-103-032-0000 16-11-103-003-0000 16-11-102-005-0000 16-11-1108-001-0000 16-11-1108-001-0000 16-11-1108-001-0000 16-11-1108-001-0000 16-11-1108-001-0000 16-11-1108-00000 16-11-1108-00000 17-17-102-0000000 17-17-102-0000000 17-17-102-046-0000 17-17-102-046-0000 17-17-102-021-0000 16-02-329-046-0000 | 2241 W MONROE ST 2244 W ADAMS ST 641 N ST LOUIS AVE 515 N LAWNDALE AVE 430 N LAWNDALE AVE 443 N LAWNDALE AVE 525 N LAWNDALE AVE 525 N AVERS AVE 714 N HAMLIN AVE 740 N HAMLIN AVE 545 N ST LOUIS AVE 545 N ST LOUIS AVE 546 N ST LOUIS AVE 267 N WHIPPLE ST 2824 W FULTON ST 175 LAFLIN ST 1456 W MONROE ST 1426 W MONROE ST 1426 LAFLIN ST 195 LAFLIN ST 196 LAFLIN ST 197 LAFLIN ST 1456 W MONROE ST 1426 W MONROE ST 1426 HAMLIN AVE 835 N HAMLIN AVE | Owned by City - Owned by City Y | RM-5 RM-5 RS-3 RT-4 RT-4 RT-4 RT-4 RT-4 RT-4 RT-4 RT-4 | 27 NEAR WEST SIDE 27 NEAR WEST SIDE 27 NEAR WEST SIDE 27 HUMBOLDT PARK 27 NEAR WEST SIDE | Unverified Unverified Verified Verified Verified Unverified Partially Verified Partially Verified Unverified Unverified Unverified Unverified Unverified Partially Verified Partially Verified Partially Verified Partially Verified Partially Verified Unverified Unverified Unverified Unverified Unverified Unverified Unverified | 8/11/2003 |
| 17-18-107-027-0000 16-11-210-006-0000 16-11-124-020-0000 16-11-131-038-0000 16-11-131-038-0000 16-11-131-033-0000 16-11-124-016-0000 16-11-103-032-0000 16-11-103-032-0000 16-11-103-005-0000 16-11-103-005-0000 16-11-218-001-0000 16-11-218-001-0000 16-11-116-022-0000 16-11-116-022-0000 16-11-110-0000 16-11-117-102-00000 17-17-102-00000 17-17-102-046-0000 17-17-102-046-0000 17-17-102-041-0000 17-17-102-041-0000 18-02-329-046-0000 16-02-329-046-0000 16-02-329-046-0000 | 2241 W MONROE ST 2244 W ADAMS ST 641 N ST LOUIS AVE 515 N LAWNDALE AVE 430 N LAWNDALE AVE 443 N LAWNDALE AVE 525 N LAWNDALE AVE 525 N LAWNDALE AVE 535 N AVERS AVE 740 N HAMLIN AVE 3825 W CHICAGO AVE 548 N ST LOUIS AVE 545 N ST LOUIS AVE 545 N ST LOUIS AVE 546 N W HIPPLE ST 2824 W FULTON ST 175 LAFLIN ST 1456 W MONROE ST 1426 W MONROE ST 195 LAFLIN ST 1835 N HAMLIN SY 848 N RIOGEWAY AVE | Owned by City | RM-5 RM-5 RS-3 RT-4 RT-4 RT-4 RT-4 RT-4 RT-4 RT-4 RT-4 | 27 NEAR WEST SIDE 27 NEAR WEST SIDE 27 NEAR WEST SIDE 27 HUMBOLDT PARK 27 HEMBOLDT PARK 27 NEAR WEST SIDE | Unverified Unverified Verified Verified Verified Unverified Unverified Unverified Unverified Partially Verified Partially Verified Partially Verified Partially Verified Partially Verified Partially Verified Unverified Unverified Unverified Unverified Partially Verified Unverified Unverified Unverified Unverified Unverified Unverified | 8/11/2003 |
| 17-18-107-027-0000 16-11-210-000-00000 16-11-124-020-0000 16-11-131-038-0000 16-11-131-038-0000 16-11-131-030-0000 16-11-124-016-00000 16-11-103-032-00000 16-11-103-032-00000 16-11-103-032-00000 16-11-217-013-00000 16-11-217-013-00000 16-11-218-001-00000 16-11-116-022-00000 16-11-116-022-00000 16-11-1102-026-00000 17-17-102-026-00000 17-17-102-045-00000 17-17-102-045-00000 17-17-102-021-00000 17-17-102-021-00000 16-02-3329-046-00000 16-02-3329-046-00000 16-02-3330-025-00000 | 2241 W MONROE ST 2244 W ADAMS ST 641 N ST LOUIS AVE 515 N LAWNDALE AVE 430 N LAWNDALE AVE 449 N LAWNDALE AVE 525 N LAWNDALE AVE 525 N LAWNDALE AVE 525 N AVERS AVE 740 N HAMLIN AVE 3825 W CHICAGO AVE 548 N ST LOUIS AVE 545 N ST LOUIS AVE 545 N ST LOUIS AVE 546 N WHIPPLE ST 2824 W FULTON ST 175 LAFLIN ST 1426 W MONROE ST 1426 W MONROE ST 1424 W MONROE ST 195 LAFLIN ST 1835 N HAMLIN AVE 848 N RIDGEWAY AVE 848 N RIDGEWAY AVE 848 N RIDGEWAY AVE 848 N RIDGEWAY AVE | Owned by City | RM-5 RM-5 RF-3 RT-4 RT-4 RT-4 RT-4 RT-4 RT-4 RT-4 RT-4 | 27 NEAR WEST SIDE 27 NEAR WEST SIDE 27 NEAR WEST SIDE 27 NEAR WEST SIDE 27 HUMBOLDT PARK 28 HUMBOLDT PARK 29 HUMBOLDT PARK 21 EAST GARFIELD PARK 21 EAST GARFIELD PARK 21 NEAR WEST SIDE 27 HUMBOLDT PARK | Unverified Unverified Verified Verified Verified Unverified Partially Verified Partially Verified Partially Verified Unverified Unverified Unverified Unverified Unverified Unverified Unverified Unverified Unverified | 8/11/2003 |
| 17-18-107-027-0000 16-11-121-000000000000000000000000000000 | 2241 W MONROE ST 2244 W ADAMS ST 641 N ST LOUIS AVE 515 N LAWNDALE AVE 430 N LAWNDALE AVE 443 N LAWNDALE AVE 525 N LAWNDALE AVE 525 N LAWNDALE AVE 525 N LAWNDALE AVE 525 N LAWNDALE AVE 535 N AVERS AVE 740 N HAMLIN AVE 3425 W CHICAGO AVE 548 N ST LOUIS AVE 545 N ST LOUIS AVE 546 N ST LOUIS AVE 426 N WHIPPLE ST 2824 W FULTON ST 175 LAFLIN ST 1456 W MONROE ST 1424 W MONROE ST 1425 LAFLIN ST 195 LAFLIN ST 195 LAFLIN ST 1835 N HAMLIN AVE 848 N RIGGEWAY AVE 848 N RIGGEWAY AVE 842 N LAWNDALE AVE 2617 W MONROE ST | Owned by City | RM-5 RM-5 RS-3 RT-4 RT-4 RT-4 RT-4 RT-4 RT-4 RT-4 RT-4 | 27 NEAR WEST SIDE 27 NEAR WEST SIDE 27 NEAR WEST SIDE 27 HUMBOLDT PARK 27 HEAR WEST SIDE 27 NEAR STANGARD 27 NEAR S | Unverified Unverified Verified Verified Verified Unverified Partially Verified Partially Verified Partially Verified Unverified Unverified Unverified Unverified Partially Verified Partially Verified Partially Verified Partially Verified Unverified Unverified Unverified Unverified Unverified Unverified Unverified Unverified Verified | 8/11/2003 |
| 17-18-107-027-0000 16-11-121-000000000000000000000000000000 | 2241 W MONROE ST 2244 W ADAMS ST 641 N ST LOUIS AVE 515 N LAWNDALE AVE 430 N LAWNDALE AVE 443 N LAWNDALE AVE 525 N LAWNDALE AVE 525 N AVERS AVE 740 N HAMLIN AVE 3825 W CHICAGO AVE 548 N ST LOUIS AVE 545 N ST LOUIS AVE 545 N ST LOUIS AVE 546 N WHIPPLE ST 2824 W FULTON ST 175 LAFLIN ST 1456 W MONROE ST 1426 W MONROE ST 195 LAFLIN ST 835 N HAMLIN AVE 848 N RIGGEWAY AVE 848 N RIGGEWAY AVE 842 N LAWNDALE AVE 5617 W MONROE ST 195 LAFLIN ST 835 N HAMLIN AVE 848 N RIGGEWAY AVE 842 N LAWNDALE AVE 5617 W MONROE ST 195 LAFLIN ST 835 N HAMLIN AVE 848 N RIGGEWAY AVE 842 N LAWNDALE AVE 5617 W MONROE ST 1817 N ST LOUIS AVE | Owned by City | RM-5 RM-5 RF-3 RT-4 RT-4 RT-4 RT-4 RT-4 RT-4 RT-4 RT-4 | 27 NEAR WEST SIDE 27 NEAR WEST SIDE 27 NEAR WEST SIDE 27 HUMBOLDT PARK 27 NEAR WEST SIDE 28 SARFIELD PARK 27 HUMBOLDT PARK | Unverified Unverified Verified Verified Verified Unverified Unverified Unverified Unverified Unverified Unverified Unverified Unverified Partially Verified Partially Verified Partially Verified Partially Verified Unverified Unverified Unverified Unverified Unverified Partially Verified Partially Verified Partially Verified Partially Verified Unverified | 8/11/2003 |
| 17-18-107-027-000 16-11-210-006-0000 16-11-124-020-0000 16-11-131-038-0000 16-11-131-038-0000 16-11-131-033-0000 16-11-124-016-0000 16-11-103-032-0000 16-11-103-032-0000 16-11-103-032-0000 16-11-103-032-0000 16-11-116-022-0000 16-11-116-022-0000 16-11-113-036-0000 16-11-114-0000 16-12-07-025-0000 17-17-102-026-0000 17-17-102-026-0000 17-17-102-045-0000 17-17-102-045-0000 17-17-102-021-0000 16-02-329-046-0000 16-02-329-047-0000 16-02-329-047-0000 16-02-329-047-0000 16-02-329-047-0000 16-02-329-047-0000 16-02-329-047-0000 16-02-329-047-0000 16-02-329-047-0000 16-02-329-047-0000 16-02-329-047-0000 16-02-329-047-0000 16-02-421-018-0000 16-01-01-01-000000 16-01-01-01-0000000000 | 2241 W MONROE ST 2244 W ADAMS ST 641 N ST LOUIS AVE 515 N LAWNDALE AVE 430 N LAWNDALE AVE 449 N LAWNDALE AVE 525 N LAWNDALE AVE 525 N AVERS AVE 740 N HAMLIN AVE 740 N HAMLIN AVE 3825 W CHICAGO AVE 548 N ST LOUIS AVE 545 N ST LOUIS AVE 545 N ST LOUIS AVE 546 N WHIPPLE ST 2824 W FULTON ST 175 LAFLIN ST 1426 W MONROE ST 1426 W MONROE ST 1424 W MONROE ST 195 LAFLIN ST 1835 N HAMLIN AVE 848 N RIGGEWAY AVE 848 N RIGGEWAY AVE 842 N LAWNDALE AVE 2617 W MONROE ST 1917 N ST LOUIS AVE 842 N LAWNDALE AVE 8417 N ST LOUIS AVE | Owned by City | RM-5 RM-5 RM-5 RM-5 RF-3 RT-4 RT-4 RT-4 RT-4 RT-4 RT-4 RT-4 RT-4 | 27 NEAR WEST SIDE 27 NEAR WEST SIDE 27 NEAR WEST SIDE 27 HUMBOLDT PARK 27 HOMBOLDT PARK 27 NEAR WEST SIDE 27 HUMBOLDT PARK 27 HUMBOLDT PARK 27 HUMBOLDT PARK 27 HUMBOLDT PARK 28 HUMBOLDT PARK 27 HUMBOLDT PARK 28 HUMBOLDT PARK 29 HUMBOLDT PARK 29 HUMBOLDT PARK 29 HUMBOLDT PARK 21 HUMB | Unverified Unverified Verified Verified Verified Unverified Verified Partially Verified Partially Verified Partially Verified Unverified Unverified Unverified Unverified Unverified Unverified Unverified Verified Verified Verified Verified Verified | 8/11/2003 |
| 17-18-107-027-0000 16-11-121-000000000000000000000000000000 | 2241 W MONROE ST 2244 W ADAMS ST 641 N ST LOUIS AVE 515 N LAWNDALE AVE 430 N LAWNDALE AVE 443 N LAWNDALE AVE 525 N LAWNDALE AVE 525 N LAWNDALE AVE 525 N LAWNDALE AVE 535 N AVERS AVE 740 N HAMLIN AVE 342 N HAMLIN AVE 545 N ST LOUIS AVE 545 N ST LOUIS AVE 546 N ST LOUIS AVE 547 N ST LOUIS AVE 548 N ST LOUIS AVE 549 N ST LOUIS AVE 549 N ST LOUIS AVE 540 N WHIPPLE ST 12824 W FULTON ST 17 S LAFLIN ST 1426 W MONROE ST 1424 W MONROE ST 1424 W MONROE ST 1425 LAFLIN ST 1835 N HAMLIN AVE 848 N RIOGEWAY AVE 842 N LAWNDALE AVE 5617 W MONROE ST 1817 N ST LOUIS AVE 2852 W VAN BUREN ST 2852 W VAN BUREN ST 2852 W VAN BUREN ST 2854 W VAN BUREN ST 2854 W VAN BUREN ST 2854 W HFITH AVE | Owned by City | RM-5 RM-5 RF-3 RT-4 RT-4 RT-4 RT-4 RT-4 RT-4 RT-4 RT-4 | 27 NEAR WEST SIDE 27 NEAR WEST SIDE 27 NEAR WEST SIDE 27 HUMBOLDT PARK 27 HEAR WEST SIDE 27 NEAR STEID PARK 27 HUMBOLDT PARK 27 HUMBOLDT PARK 27 HUMBOLDT PARK 27 EAST GARFIELD PARK 28 EAST GARFIELD PARK 29 EAST GARFIELD PARK 21 EAST GARFIELD PA | Unverified Unverified Verified Verified Verified Unverified Partially Verified Partially Verified Unverified Unverified Unverified Unverified Unverified Unverified Partially Verified Partially Verified Partially Verified Partially Verified Unverified Verified Verified Verified | 8/11/2003 |
| 17-18-107-027-0000 16-11-210-000-00000 16-11-124-020-0000 16-11-131-038-0000 16-11-131-033-0000 16-11-124-016-0000 16-11-124-016-0000 16-11-103-032-0000 16-11-103-032-0000 16-11-103-032-0000 16-11-103-005-0000 16-11-103-005-0000 16-11-116-022-0000 16-11-116-022-0000 16-11-116-022-0000 16-11-116-022-0000 17-17-102-026-0000 17-17-102-045-0000 17-17-102-045-0000 17-17-102-045-0000 17-17-102-045-0000 17-17-102-045-0000 17-17-102-045-0000 16-02-329-047-0000 16-02-329-047-0000 16-02-329-047-0000 16-13-123-025-0000 16-13-123-025-0000 16-13-123-025-0000 16-13-123-027-0000 16-13-123-027-0000 16-13-123-027-0000 16-13-123-027-0000 16-13-106-003-00000 17-07-327-010-00000 | 2241 W MONROE ST 2244 W ADAMS ST 641 N ST LOUIS AVE 515 N LAWNDALE AVE 430 N LAWNDALE AVE 443 N LAWNDALE AVE 525 N LAWNDALE AVE 525 N LAWNDALE AVE 535 N AVERS AVE 740 N HAMLIN AVE 3825 W CHICAGO AVE 548 N ST LOUIS AVE 545 N ST LOUIS AVE 545 N ST LOUIS AVE 546 N WHIPPLE ST 2824 W FULTON ST 175 LAFLIN ST 1456 W MONROE ST 1426 W MONROE ST 1426 W MONROE ST 195 LAFLIN ST 835 N HAMLIN AVE 842 N LAWNDALE AVE 842 N LAWNDALE AVE 842 N LAWNDALE AVE 841 N ST LOUIS AVE 842 N LAWNDALE AVE 843 N RIOGEWAY AVE 844 N RIOGEWAY AVE 842 N LAWNDALE AVE 2852 W VAN BUREN ST 2861 T LOUIS AVE 2882 W VAN BUREN ST 2881 W FIFTH AVE | Owned by City | RM-5 RM-5 RF-3 RT-4 RT-4 RT-4 RT-4 RT-4 RT-4 RT-4 RT-4 | 27 NEAR WEST SIDE 27 NEAR WEST SIDE 27 NEAR WEST SIDE 27 NEAR WEST SIDE 27 HUMBOLDT PARK 28 HUMBOLDT PARK 29 HUMBOLDT PARK 20 HUMBOLDT PARK 21 HUMBOLDT PARK 21 NEAR WEST SIDE 21 NEAR WEST SIDE 27 NEAR WEST SIDE 27 NEAR WEST SIDE 27 HEAR WEST SIDE 27 HUMBOLDT PARK 27 HAST GARFIELD PARK 27 EAST GARFIELD PARK 28 EAST GAR | Unverified Unverified Verified Verified Verified Unverified Verified Partially Verified Partially Verified Verified Unverified Unverified Unverified Unverified Unverified Verified Verified Verified Verified Verified Verified | 8/11/2003 |
| 17-18-107-027-0000 16-11-121-000000000000000000000000000000 | 2241 W MONROE ST 2244 W ADAMS ST 641 N ST LOUIS AVE 515 N LAWNDALE AVE 430 N LAWNDALE AVE 443 N LAWNDALE AVE 525 N LAWNDALE AVE 525 N LAWNDALE AVE 525 N AVERS AVE 740 N HAMLIN AVE 3825 W CHICAGO AVE 548 N ST LOUIS AVE 545 N ST LOUIS AVE 545 N ST LOUIS AVE 546 N WHIPPLE ST 2824 W FULTON ST 175 LAFLIN ST 1426 W MONROE ST 1426 W MONROE ST 1424 W MONROE ST 195 LAFLIN ST 1835 N HAMLIN AVE 848 N RIGGEWAY AVE 848 N RIGGEWAY AVE 841 N ST LOUIS AVE 852 W VAN BUREN ST 2841 W GUTTON ST 195 LAFLIN ST 195 LAFLIN ST 105 LAFLIN S | Owned by City | RM-5 RM-5 RM-5 RM-5 RF-3 RT-4 RT-4 RT-4 RT-4 RT-4 RT-4 RT-4 RT-4 | 27 NEAR WEST SIDE 27 NEAR WEST SIDE 27 NEAR WEST SIDE 27 HUMBOLDT PARK 27 NEAR WEST SIDE 27 HUMBOLDT PARK 27 HUMBOLDT PARK 28 HUMBOLDT PARK 29 HUMBOLDT PARK 21 HUMBOLDT PARK 27 HUMBOLDT PARK 28 HUMBOLDT PARK 29 HUMBOLDT PARK 21 HUMBOLDT PARK 21 HUMBOLDT PARK 22 HUMBOLDT PARK 23 HUMBOLDT PARK 24 HUMBOLDT PARK 26 HUMBOLDT PARK 27 HUMBOLDT PARK 27 HUMBOLDT PARK 28 HUMBOLDT PARK 29 HUMBOLDT PARK 21 HUMBOLDT PARK 21 HUMBOLDT PARK 22 HAST GARFIELD PARK 23 HAST GARFIELD PARK 24 HAST GARFIELD PARK 25 HAST GARFIELD PARK 26 HAST GARFIELD PARK 27 HAST GARFIELD PARK 28 HAST GARFIELD PARK 29 HAST GARFIELD PARK 21 HAST GARFIELD PARK 21 HAST GARFIELD PARK 21 HAST GARFIELD PARK 21 HAST GARFIELD PARK 22 HAST GARFIELD PARK 23 HAST GARFIELD PARK 24 HAST GARFIELD PARK 25 HAST GARFIELD PARK 26 HAST GARFIELD PARK 27 HAST GARFIELD PARK 28 HAST GARFIELD PARK 29 HAST GARFIELD PARK 29 HAST GARFIELD PARK 21 HAST GARFIELD PARK | Unverified Unverified Verified Verified Verified Unverified Partially Verified Unverified Unverified Unverified Unverified Unverified Verified | 8/11/2003 |
| 17-18-107-027-0000 16-11-121-000000000000000000000000000000 | 2241 W MONROE ST 2244 W ADAMS ST 641 N ST LOUIS AVE 515 N LAWNDALE AVE 430 N LAWNDALE AVE 443 N LAWNDALE AVE 525 N LAWNDALE AVE 525 N LAWNDALE AVE 525 N LAWNDALE AVE 535 N AVERS AVE 740 N HAMLIN AVE 740 N HAMLIN AVE 545 N ST LOUIS AVE 545 N ST LOUIS AVE 546 N ST LOUIS AVE 546 N ST LOUIS AVE 547 N ST LOUIS AVE 558 W MONROE ST 17 S LAFLIN ST 1456 W MONROE ST 1424 W MONROE ST 1424 W MONROE ST 19 S LAFLIN ST 19 | Owned by City | RM-5 RM-5 RM-5 RM-5 RF-3 RT-4 RT-4 RT-4 RT-4 RT-4 RT-4 RT-4 RT-4 | 27 NEAR WEST SIDE 27 NEAR WEST SIDE 27 NEAR WEST SIDE 27 HUMBOLDT PARK 27 HEAR WEST SIDE 27 NEAR WEST SIDE 28 THUMBOLDT PARK 27 HUMBOLDT PARK 27 HUMBOLDT PARK 27 HUMBOLDT PARK 27 HUMBOLDT PARK 27 NEAR WEST SIDE 28 TEAT GARFIELD PARK 27 NEAR TEAT GARFIELD PARK 27 NEAR TEAT GARFIELD PARK 28 TEAT GARFIELD PARK 29 TEAT GARFIELD PARK 21 TEAT | Unverified Unverified Verified Verified Verified Unverified Partially Verified Partially Verified Unverified Unverified Unverified Unverified Unverified Unverified Partially Verified Partially Verified Partially Verified Unverified Unverified Unverified Unverified Unverified Unverified Unverified Unverified Verified Verified Verified Verified Verified Verified Verified Verified Verified | 8/11/2003 |
| 17-18-107-027-0000 16-11-121-000000000000000000000000000000 | 2241 W MONROE ST 2244 W ADAMS ST 641 N ST LOUIS AVE 515 N LAWNDALE AVE 430 N LAWNDALE AVE 440 N LAWNDALE AVE 525 N LAWNDALE AVE 525 N LAWNDALE AVE 535 N AVERS AVE 740 N HAMLIN AVE 3825 W CHICAGO AVE 548 N ST LOUIS AVE 545 N ST LOUIS AVE 545 N ST LOUIS AVE 546 N WHIPPLE ST 2824 W FULTON ST 1456 W MONROE ST 1426 W MONROE ST 1426 W MONROE ST 195 LAFLIN ST 2827 W MONROE ST 195 LAFLIN ST 2828 W TAN BURBEN ST 2828 W LAWNDALE AVE 2817 N ST LOUIS AVE 2829 W VAN BURBEN ST 2841 W FIFTH AVE 2019 W WASHINGTON BLVD 2955 W JACKSON BLVD 2830 W WILCOX ST 2740 W MONROE ST | Owned by City | RM-5 RM-5 RM-5 RM-5 RS-3 RT-4 RT-4 RT-4 RT-4 RT-4 RT-4 RT-4 RT-4 | 27 NEAR WEST SIDE 27 NEAR WEST SIDE 27 NEAR WEST SIDE 27 NEAR WEST SIDE 27 HUMBOLDT PARK 28 HUMBOLDT PARK 29 HUMBOLDT PARK 20 NEAR WEST SIDE 21 NEAR WEST SIDE 21 NEAR WEST SIDE 27 HUMBOLDT PARK 27 HUMBOLDT PARK 28 HUMBOLDT PARK 29 HUMBOLDT PARK 21 HUMBOLDT PARK 21 HUMBOLDT PARK 22 HUMBOLDT PARK 23 HUMBOLDT PARK 24 HUMBOLDT PARK 26 HUMBOLDT PARK 27 HUMBOLDT PARK 28 HUMBOLDT PARK 29 HUMBOLDT PARK 21 HUMBOLDT PARK 21 HUMBOLDT PARK 22 HAST GARFIELD PARK 23 HAST GARFIELD PARK 24 HUMBOLDT PARK 25 HAST GARFIELD PARK 26 HAST GARFIELD PARK 27 HAST GARFIELD PARK 28 HAST GARFIELD PARK 29 HAST GARFIELD PARK 21 HAST GARFIELD PARK 21 HAST GARFIELD PARK 21 HAST GARFIELD PARK 21 HAST GARFIELD PARK 22 HAST GARFIELD PARK 23 HAST GARFIELD PARK 24 HAST GARFIELD PARK 25 HAST GARFIELD PARK 26 HAST GARFIELD PARK 27 HAST GARFIELD PARK 28 HAST GARFIELD PARK 29 HAST GARFIELD PARK 21 HAST GARFIELD PARK 22 HAST GARFIELD PARK 23 HAST GARFIELD PARK 24 HAST GARFIELD PARK 25 HAST GARFIELD PARK 26 HAST GARFIELD PARK 27 HAST GARFIELD PARK 28 HAST GARFIELD PARK 29 HAST GARFIELD PARK 21 HAST GARFIELD PARK | Unverified Unverified Verified Verified Verified Verified Unverified Verified Partially Verified Partially Verified Partially Verified Verified Unverified Unverified Unverified Verified | 8/11/2003 |
| 17-18-107-027-0000 16-11-121-000000000000000000000000000000 | 2241 W MONROE ST 2244 W ADAMS ST 641 N ST LOUIS AVE 515 N LAWNDALE AVE 430 N LAWNDALE AVE 443 N LAWNDALE AVE 525 N LAWNDALE AVE 525 N LAWNDALE AVE 525 N LAWNDALE AVE 535 N AVERS AVE 740 N HAMLIN AVE 740 N HAMLIN AVE 545 N ST LOUIS AVE 545 N ST LOUIS AVE 546 N ST LOUIS AVE 546 N ST LOUIS AVE 547 N ST LOUIS AVE 558 W MONROE ST 17 S LAFLIN ST 1456 W MONROE ST 1424 W MONROE ST 1424 W MONROE ST 19 S LAFLIN ST 19 | Owned by City | RM-5 RM-5 RM-5 RM-5 RF-3 RT-4 RT-4 RT-4 RT-4 RT-4 RT-4 RT-4 RT-4 | 27 NEAR WEST SIDE 27 NEAR WEST SIDE 27 NEAR WEST SIDE 27 HUMBOLDT PARK 27 HEAR WEST SIDE 27 NEAR WEST SIDE 28 THUMBOLDT PARK 27 HUMBOLDT PARK 27 HUMBOLDT PARK 27 HUMBOLDT PARK 27 HUMBOLDT PARK 27 NEAR WEST SIDE 28 TEAT GARFIELD PARK 27 NEAR TEAT GARFIELD PARK 27 NEAR TEAT GARFIELD PARK 28 TEAT GARFIELD PARK 29 TEAT GARFIELD PARK 21 TEAT | Unverified Unverified Verified Verified Verified Unverified Partially Verified Partially Verified Unverified Unverified Unverified Unverified Unverified Unverified Partially Verified Partially Verified Partially Verified Unverified Unverified Unverified Unverified Unverified Unverified Unverified Unverified Verified Verified Verified Verified Verified Verified Verified Verified Verified | 8/11/2003 |

| 16-13-103-013-0000 | 2911 W MADISON ST | Owned by City - | C1-2 | 27 EAST GARFIELD PARK | Unverified - | - |
|---------------------------------------------------------------------------------------------------------------------------------------------------------------------------------------------------------------------------------------------------------------------------------------------------------------------------------------------------------------------------------------------------------------------------------------------------------------------------------------------------------------------------------------------------------------------------------------------------------------------------------------------------------------------------------------------------------------------------------------------------------------------------------------------------------------------------------------|----------------------------------------------------------------------------------------------------------------------------------------------------------------------------------------------------------------------------------------------------------------------------------------------------------------------------------------------------------------------------------------------------------------------------------------------------------------------------------|---------------------------------------------------------------------------------------------------------------------------------------------------------------------------------------------------------------------------------------------------------------------------------------------------------------------------------------------------------------------------------------------------------------------------------------------------------------------------------------------------------------------------------------------------------------------------------------------------------------------------------------------------------------------------------------------------------------|--------------------------------------------------------------------------------------------------------------------------------------------------------------------------------------------------------------------------------------------------------------------------------------------------------------------------------------------------------------------------------------------------------------------------------------------------------------------------------------------------------------------------------------------------------------------------------------------------------------------------------------------------------------------------------------------------------------------------------------------------------------------------------------------------------------------------------------------------------------------------------------------------------------------------------------------------------------------------------------------------------------------------------------------------------------------------------------------------------------------------------------------------------------------------------------------------------------------------------------------------------------------------------------------------------------|---------------------------------------------------------------------------------------------------------------------------------------------------------------------------------------------------------------------------------------------------------------------------------------------------------------------------------------------------------------------------------------------------------------------------------------------------------------------------------------------------------------------------------------------------------------------------------------------------------------------------------------------------------------------------------------------------------------------------------------------------------------------------------------------------------------------------------------------------------------------------------------------------------------------------------|--------------------------------------------------------------------------------------------------------------------------------------------------------------------------------------------------------------------------------------------------------------------------------------------------------------------------------------------------------------------------------------------------------------------------------------------------------------------------------------------------------------------------------------------------------------------------------------------------------------------------------------------------------------------------------------------------------------------------------------------------------------------------------------------------------------------------------------------------------------------------------------------------------------------------------------------------------------------------------------------------------------------------------------------------------------------------------------------------------------------------------------------------------------------------------------------------------------------------------------------------------------------------------------------------------------------------------------------------------------------------------------------------------------------------------------------------------------------------------------------------------------------------------------------------------------------------------------------------------------------------------------------------------------------------------------------------------------------------------------------------------------------------------------------------------------------------------------------------------------------------------------------------------------------------------------------------------------------------------------------------------------------------------------------------------------------------------------------------------------------------------|----------------------------------------------------------------------------------------------------------------------|
| 16-13-202-008-0000 | 2537 W MADISON ST | Owned by City - | C1-2 | 27 NEAR WEST SIDE | Unverified - | - |
| 6-12-322-003-0000 | 2851 W LAKE ST | Owned by City - | M1-2 | 27 EAST GARFIELD PARK | Unverified - | - |
| 6-12-427-055-0000 | 20 N CAMPBELL AVE | Owned by City - | M1-1 | 27 NEAR WEST SIDE | Unverified - | = |
| 5-13-106-011-0000 | 2819 W FIFTH AVE | Owned by City - | C1-2 | 27 EAST GARFIELD PARK | Unverified - | - |
| 5-13-205-040-0000 | 2611 W MONROE ST | Owned by City - | M1-2 | 27 EAST GARFIELD PARK | Unverified - | - |
| 5-12-428-024-0000 | 2426 W MADISON ST | Owned by City - | B3-3 | 27 NEAR WEST SIDE | Unverified - | - |
| 5-13-209-048-0000 | 2617 W WILCOX ST | Owned by City - | PD 843 | 27 EAST GARFIELD PARK | Unverified - | - |
| 5-12-312-017-0000 | 3128 W LAKE ST 953 N DRAKE AVE | Owned by City - | M1-3 | 27 EAST GARFIELD PARK 27 HUMBOLDT PARK | Unverified - | 0/12/2016 |
| 6-02-416-002-0000 6-12-416-018-0000 | 2519 W LAKE ST | Owned by City - Owned by City - | RS-3 PMD 4 | 27 NEAR WEST SIDE | Verified Unverified - | 9/13/2016 - |
| 6-12-329-040-0000 | 3014 W MADISON ST | Owned by City - | B3-2 | 27 EAST GARFIELD PARK | Unverified - | - |
| 6-12-331-034-0000 | 2832 W MADISON ST | Owned by City - | C1-2 | 27 EAST GARFIELD PARK | Unverified - | _ |
| 6-02-427-024-0000 | 838 N CHRISTIANA AVE | Owned by City - | RS-3 | 27 HUMBOLDT PARK | Verified | 9/26/1978 - |
| 7-05-412-035-0000 | 934 N ELSTON AVE | Owned by City - | M3-3 | 27 WEST TOWN | Partially Verified - | - |
| 6-12-427-063-0000 | 2547 W WARREN BLVD | Owned by City - | RT-4 | 27 NEAR WEST SIDE | Unverified - | - |
| 6-12-308-058-0000 | 3101 W FULTON BLVD | Owned by City - | POS-2 | 27 EAST GARFIELD PARK | Partially Verified | 8/10/1970 - |
| 6-02-420-032-0000 | 824 N ST LOUIS AVE | Owned by City - | RS-3 | 27 HUMBOLDT PARK | Unverified - | - |
| 7-04-420-011-0000 | 318 W OAK ST | Owned by City - | B3-3 | 27 NEAR NORTH SIDE | Partially Verified - | - |
| 6-13-121-004-0000 | 2949 W JACKSON BLVD | Owned by City - | RT-4 | 27 EAST GARFIELD PARK | Unverified - | - |
| 6-02-419-016-0000 | 856 N DRAKE AVE | Owned by City - | RS-3 | 27 HUMBOLDT PARK | Unverified - | - |
| 5-12-415-031-0000 | 2659 W LAKE ST | Owned by City - | M1-2 | 27 EAST GARFIELD PARK | Partially Verified | 4/27/1973 - |
| 5-13-223-020-0000 | 2758 W VAN BUREN ST | Owned by City - | C1-3 | 27 EAST GARFIELD PARK | Partially Verified | 2/24/1976 - |
| 7-04-420-023-0000 | 314 W OAK ST | Owned by City - | PD 477 | 27 NEAR NORTH SIDE | Partially Verified - | - |
| 5-02-402-020-0000 | 3524 W THOMAS ST | Owned by City - | POS-2 | 27 HUMBOLDT PARK | Unverified - | - |
| 7-05-412-004-0000 | 959 N RACINE AVE | Owned by City - | RT-4 | 27 WEST TOWN | Partially Verified - | - |
| 6-02-313-044-0000 6-12-427-042-0000 | 1002 N RIDGEWAY AVE 2512 W MADISON ST | Owned by City - Owned by City - | B1-2 C2-2 | 27 HUMBOLDT PARK 27 NEAR WEST SIDE | Unverified - Partially Verified | 8/4/1971 - |
| 5-12-312-012-0000 5-12-312-012-0000 | 3152 W LAKE ST | Owned by City - | C1-3 | 27 EAST GARFIELD PARK | Partially Verified | 5/10/1972 - |
| 6-13-208-004-0000 | 2751 W WILCOX ST | Owned by City - | RT-4 | 27 EAST GARFIELD PARK | Partially Verified | 6/12/1980 - |
| 6-13-204-045-0000 | 2752 W WILCOX ST | Owned by City - | RT-4 | 27 EAST GARFIELD PARK | Partially Verified | 6/13/1972 - |
| 5-12-427-043-0000 | 2510 W MADISON ST | Owned by City - | C2-2 | 27 NEAR WEST SIDE | Partially Verified | 6/23/1969 - |
| i-13-104-007-0000 | 2953 W MONROE ST | Owned by City - | RT-4 | 27 EAST GARFIELD PARK | Unverified - | -, -/==== |
| 5-12-427-026-0000 | 2507 W WARREN BLVD | Owned by City - | M1-1 | 27 NEAR WEST SIDE | Partially Verified | 12/11/1986 - |
| 5-12-322-001-0000 | 2857 W LAKE ST | Owned by City - | M1-2 | 27 EAST GARFIELD PARK | Unverified - | |
| 6-13-108-014-0000 | 2933 W FIFTH AVE | Owned by City - | C1-2 | 27 EAST GARFIELD PARK | Partially Verified | 9/25/1974 - |
| 7-07-327-023-0000 | 2046 W WARREN BLVD | Owned by City - | C1-3 | 27 NEAR WEST SIDE | Unverified - | |
| 5-13-108-021-0000 | 2911 W MONROE ST | Owned by City - | RT-4 | 27 EAST GARFIELD PARK | Partially Verified | 3/28/1973 - |
| 5-12-306-020-0000 | 324 N FRANCISCO AVE | Owned by City - | PMD 4 | 27 EAST GARFIELD PARK | Partially Verified | 7/29/1971 - |
| 5-13-223-021-0000 | 2754 W VAN BUREN ST | Owned by City - | C1-3 | 27 EAST GARFIELD PARK | Unverified - | - |
| 5-12-419-017-0000 | 2541 W MAYPOLE AVE | Owned by City - | M1-2 | 27 NEAR WEST SIDE | Partially Verified | 3/20/1973 - |
| 5-12-427-044-0000 | 2508 W MADISON ST | Owned by City - | C2-2 | 27 NEAR WEST SIDE | Partially Verified | 9/19/1972 - |
| 5-02-330-030-0000 | 830 N LAWNDALE AVE | Owned by City - | RS-3 | 27 HUMBOLDT PARK | Unverified - | = |
| 7-07-326-005-0000 | 2135 W WASHINGTON BLVD | Owned by City - | RT-4 | 27 NEAR WEST SIDE | Partially Verified - | - |
| 5-02-316-001-0000 | 1059 N MONTICELLO AVE | Owned by City - | RS-3 | 27 HUMBOLDT PARK | Unverified - | - |
| 5-13-223-023-0000 | 2750 W VAN BUREN ST | Owned by City - | C1-3 | 27 EAST GARFIELD PARK | Unverified - | - |
| 5-13-223-022-0000 | 2752 W VAN BUREN ST | Owned by City - | C1-3 | 27 EAST GARFIELD PARK | Unverified - | - |
| 7-04-420-009-0000 | 325 W WENDELL ST | Owned by City - | B3-2 | 27 NEAR NORTH SIDE | Partially Verified - | - |
| 5-12-316-011-0000 | 209 N MOZART ST | Owned by City - | M1-2 | 27 EAST GARFIELD PARK | Unverified - | 2/4/4075 |
| 6-13-108-005-0000 6-12-314-042-0000 | 2957 W FIFTH AVE 216 N FRANCISCO AVE | Owned by City - Owned by City - | C1-2 M1-2 | 27 EAST GARFIELD PARK 27 EAST GARFIELD PARK | Partially Verified Partially Verified | 2/4/1975 - |
| 7-18-110-019-0000 | 120 S HOYNE AVE | Owned by City - | POS-2 | 27 NEAR WEST SIDE | Unverified - | 9/2/1986 - |
| 5-12-427-025-0000 | 2509 W WARREN BLVD | Owned by City - | M1-1 | 27 NEAR WEST SIDE | Partially Verified | 11/5/1973 - |
| 5-11-207-025-0000 | 3250 W CHICAGO AVE | Owned by City - | PD 407 | 27 HUMBOLDT PARK | Partially Verified | 6/30/1931 - |
| 5-13-103-020-0000 | 2952 W MONROE ST | Owned by City - | RT-4 | 27 EAST GARFIELD PARK | Unverified - | 0/30/1331 |
| 5-02-306-013-0000 | 1125 N LAWNDALE AVE | Owned by City - | RS-3 | 27 HUMBOLDT PARK | Unverified - | _ |
| 5-12-311-038-0000 | 253 N FRANCISCO AVE | Owned by City - | RT-4 | 27 EAST GARFIELD PARK | Partially Verified | 1/30/1980 - |
| 5-13-223-029-0000 | 2734 W VAN BUREN ST | Owned by City - | M1-3 | 27 EAST GARFIELD PARK | Partially Verified | 10/18/1979 - |
| 7-07-435-003-0000 | 1641 W WARREN BLVD | Owned by City - | RT-4 | 27 NEAR WEST SIDE | Unverified - | |
| 5-12-314-026-0000 | 217 N SACRAMENTO BLVD | Owned by City - | M1-2 | 27 EAST GARFIELD PARK | Unverified - | - |
| 5-12-427-018-0000 | 2525 W WARREN BLVD | Owned by City - | RT-4 | 27 NEAR WEST SIDE | Partially Verified | 11/14/1989 - |
| 7-18-114-017-0000 | 212 S BELL AVE | Owned by City - | RM-5 | 27 NEAR WEST SIDE | Partially Verified - | - |
| '-07-434-020-0000 | 1710 W MADISON ST | Owned by City - | C1-3 | 27 NEAR WEST SIDE | Partially Verified - | - |
| 5-13-123-017-0000 | 329 S FRANCISCO AVE | Owned by City - | RT-4 | 27 EAST GARFIELD PARK | Partially Verified | 8/6/1980 - |
| 7-07-409-041-0000 | 1810 W WALNUT ST | Owned by City - | PMD 4 | 27 NEAR WEST SIDE | Partially Verified - | - |
| 7-07-409-031-0000 | 1836 W WALNUT ST | Owned by City - | PMD 4 | 27 NEAR WEST SIDE | Partially Verified - | = |
| -13-108-009-0000 | 2947 W FIFTH AVE | Owned by City - | C1-2 | 27 EAST GARFIELD PARK | Unverified - | Ē |
| 7-04-310-025-0000 | 1106 N LARRABEE ST | Owned by City - | C1-2 | 27 NEAR NORTH SIDE | Unverified - | = |
| 7-07-327-022-0000 | 2048 W WARREN BLVD | Owned by City - | C1-3 | 27 NEAR WEST SIDE | Unverified - | - |
| 5-13-216-027-0000 | 317 S CALIFORNIA AVE | Owned by City - | B3-2 | 27 EAST GARFIELD PARK | Partially Verified | 9/26/1973 - |
| 7-18-102-053-0000 | 2128 W MONROE ST | Owned by City - | RM-5 | 27 NEAR WEST SIDE | Partially Verified - | - |
| 5-13-105-005-0000 | 2843 W MADISON ST | Owned by City - | C1-2 | 27 EAST GARFIELD PARK | Partially Verified | 10/12/1982 - |
| 05 443 005 0000 | | Owned by City - | RT-4 | 27 WEST TOWN | Partially Verified - | = |
| | 957 N RACINE AVE | | | 27 NEAD MODELL CIDE | | - |
| -04-420-010-0000 | 325 W WENDELL ST | Owned by City - | B3-2 RT-4 | 27 NEAR NORTH SIDE | Partially Verified - | |
| -04-420-010-0000 -13-108-043-0000 | 325 W WENDELL ST 2912 W WILCOX ST | Owned by City - Owned by City - | RT-4 | 27 EAST GARFIELD PARK | Unverified - | - 5/19/1077 |
| -04-420-010-0000 i-13-108-043-0000 i-13-116-030-0000 | 325 W WENDELL ST 2912 W WILCOX ST 2938 W JACKSON BLVD | Owned by City - Owned by City - Owned by City - | RT-4 RT-4 | 27 EAST GARFIELD PARK 27 EAST GARFIELD PARK | Unverified - Partially Verified | 5/18/1977 - - |
| -04-420-010-0000 -13-108-043-0000 -13-116-030-0000 -02-330-029-0000 | 325 W WENDELL ST 2912 W WILCOX ST 2938 W JACKSON BLVD 832 N LAWNDALE AVE | Owned by City - Owned by City - Owned by City - Owned by City - | RT-4 RT-4 RS-3 | 27 EAST GARFIELD PARK 27 EAST GARFIELD PARK 27 HUMBOLDT PARK | Unverified - Partially Verified Unverified - | 5/18/1977 - - |
| 7-04-420-010-0000 5-13-108-043-0000 5-13-116-030-0000 5-02-330-029-0000 7-17-102-040-0000 | 325 W WENDELL ST 2912 W WILCOX ST 2938 W JACKSON BLVD 832 N LAWNDALE AVE 1414 W MONROE ST | Owned by City - | RT-4 RT-4 RS-3 RM-5 | 27 EAST GARFIELD PARK 27 EAST GARFIELD PARK 27 HUMBOLDT PARK 27 NEAR WEST SIDE | Unverified - Partially Verified Unverified - Partially Verified - | - |
| 7-04-420-010-0000 5-13-108-043-0000 5-13-116-030-0000 5-02-330-029-0000 7-17-102-040-0000 5-13-109-046-0000 | 325 W WENDELL ST 2912 W WILCOX ST 2938 W JACKSON BLVD 832 N LAWNDALE AVE 1414 W MONROE ST 2813 W MONROE ST | Owned by City - | RT-4 RT-4 RS-3 RM-5 RT-4 | 27 EAST GARFIELD PARK 27 EAST GARFIELD PARK 27 HUMBOLDT PARK 27 NEAR WEST SIDE 27 EAST GARFIELD PARK | Unverified - Partially Verified Unverified - Partially Verified - Partially Verified | - - 3/11/1965 - |
| 7-04-420-010-0000 5-13-108-043-0000 5-13-116-030-0000 5-02-330-029-0000 7-17-102-040-0000 5-13-109-046-0000 7-09-107-004-0000 | 325 W WENDELL ST 2912 W WILCOX ST 2938 W JACKSON BLVD 832 N LAWNDALE AVE 1414 W MONROE ST 2813 W MONROE ST 468 N JEFFERSON ST | Owned by City - | RT-4 RT-4 RS-3 RM-5 RT-4 DS-5 | 27 EAST GARFIELD PARK 27 EAST GARFIELD PARK 27 HUMBOLDT PARK 27 NEAR WEST SIDE 27 EAST GARFIELD PARK 27 WEST TOWN | Unverified - Partially Verified - Unverified - Partially Verified - Partially Verified Partially Verified | 3/11/1965 - 7/9/2018 - |
| -04-420-010-0000 -13-108-043-0000 -13-116-030-0000 -02-330-029-0000 -17-102-040-0000 -13-109-046-0000 -12-419-009-0000 | 325 W WENDELL ST 2912 W WILCOX ST 2938 W JACKSON BLVD 832 N LAWNDALE AVE 1414 W MONROE ST 2813 W MONROE ST 468 N JEFFERSON ST 2559 W MAYPOLE AVE | Owned by City | RT-4 RT-4 RS-3 RM-5 RT-4 DS-5 M1-1 | 27 EAST GARFIELD PARK 27 EAST GARFIELD PARK 27 HUMBOLDT PARK 27 NEAR WEST SIDE 27 EAST GARFIELD PARK 27 WEST TOWN 27 NEAR WEST SIDE | Unverified - Partially Verified - Unverified - Partially Verified - Partially Verified Partially Verified Partially Verified | - - 3/11/1965 - |
| -04-420-010-0000 -13-108-043-0000 -13-116-030-0000 -02-330-029-0000 -17-102-040-0000 -13-109-046-0000 -09-107-004-0000 -12-419-009-0000 -12-419-056-0000 | 325 W WENDELL ST 2912 W WILCOX ST 2938 W JACKSON BLVD 832 N LAWNDALE AVE 1414 W MONROE ST 2813 W MONROE ST 468 N JEFFERSON ST 2559 W MAYPOLE AVE 18 N CAMPBELL AVE | Owned by City - | RT-4 RT-4 RS-3 RM-5 RT-4 DS-5 M1-1 M1-1 | 27 EAST GARFIELD PARK 27 EAST GARFIELD PARK 27 HUMBOLDT PARK 27 NEAR WEST SIDE 27 EAST GARFIELD PARK 27 WEST TOWN | Unverified - Partially Verified - Unverified - Partially Verified - Partially Verified Partially Verified Partially Verified Unverified - | 3/11/1965 - 7/9/2018 - |
| -04-420-010-0000 -13-108-043-0000 -13-116-030-0000 -02-330-029-0000 -17-102-040-0000 -13-109-046-0000 -09-107-004-0000 -12-419-009-0000 -12-425-0000 -02-423-021-0000 | 325 W WENDELL ST 2912 W WILCOX ST 2938 W JACKSON BLVD 832 N LAWNDALE AVE 1414 W MONROE ST 2813 W MONROE ST 468 N JEFFERSON ST 2559 W MAYPOLE AVE | Owned by City | RT-4 RT-4 RS-3 RM-5 RT-4 DS-5 M1-1 | 27 EAST GARFIELD PARK 27 EAST GARFIELD PARK 27 HUMBOLDT PARK 27 NEAR WEST SIDE 27 EAST GARFIELD PARK 27 WEST TOWN 27 NEAR WEST SIDE 27 NEAR WEST SIDE 27 NEAR WEST SIDE | Unverified - Partially Verified - Partially Verified - Partially Verified - Partially Verified Partially Verified Partially Verified Partially Verified Unverified - Partially Verified - | 3/11/1965 - 7/9/2018 - |
| -04-420-010-0000 -13-108-043-0000 -13-108-043-0000 -12-13-116-030-0000 -02-330-029-0000 -17-102-040-0000 -13-109-046-0000 -09-107-004-0000 -12-419-009-0000 -12-4219-009-0000 -12-421-0000 -09-13-10000 -12-312-010-0000 | 325 W WENDELL ST 2912 W WILCOX ST 2938 W JACKSON BLVD 832 N LAWNDALE AVE 1414 W MONROE ST 2813 W MONROE ST 468 N JEFFERSON ST 2559 W MAYPOLE AVE 18 N CAMPBELL AVE 943 N HOMAN AVE | Owned by City - | RT-4 RT-4 RS-3 RM-5 RT-4 DS-5 M1-1 M1-1 RS-3 | 27 EAST GARFIELD PARK 27 EAST GARFIELD PARK 27 HUMBOLDT PARK 27 NEAR WEST SIDE 27 EAST GARFIELD PARK 27 WEST TOWN 27 NEAR WEST SIDE 27 HUMBOLDT PARK | Unverified - Partially Verified - Unverified - Partially Verified - Partially Verified Partially Verified Partially Verified Unverified - | 3/11/1965 - 7/9/2018 - 5/16/1966 - |
| -04-420-010-000 -13-108-043-000 -13-116-030-0000 -02-330-029-0000 -13-109-046-0000 -09-107-004-0000 -12-419-009-0000 -12-427-056-0000 -02-423-021-0000 -12-312-010-0000 -12-427-045-0000 | 325 W WENDELL ST 2912 W WILCOX ST 2938 W JACKSON BLVD 832 N LAWNDALE AVE 1414 W MONROE ST 2813 W MONROE ST 468 N JEFFERSON ST 2559 W MAYPOLE AVE 18 N CAMPBELL AVE 943 N HOMAN AVE 3148 W LAKE ST | Owned by City | RT-4 RT-4 RS-3 RM-5 RT-4 DS-5 M1-1 M1-1 RS-3 M1-3 | 27 EAST GARFIELD PARK 27 EAST GARFIELD PARK 27 HUMBOLDT PARK 27 NEAR WEST SIDE 27 EAST GARFIELD PARK 27 WEST TOWN 27 NEAR WEST SIDE 27 NEAR WEST SIDE 27 HEAR WEST SIDE 27 HEAR WEST SIDE 27 HEAR WEST SIDE 27 HUMBOLDT PARK 27 EAST GARFIELD PARK | Unverified - Partially Verified - Unverified - Partially Verified - Partially Verified Partially Verified Partially Verified Unverified - Partially Verified - Partially Verified - Partially Verified - | 3/11/1965 - 7/9/2018 - 5/16/1966 - - 2/27/1980 - |
| -04-420-010-0000 -13-116-030-0000 -13-116-030-0000 -02-330-029-0000 -17-102-040-0000 -13-13-109-046-0000 -09-107-004-0000 -12-419-009-0000 -12-419-009-0000 -12-423-021-0000 -12-312-010-0000 -12-312-010-0000 -12-312-010-0000 -13-310-013-0000 | 325 W WENDELL ST 2912 W WILCOX ST 2938 W JACKSON BLVD 832 N LAWNDALE AVE 1414 W MONROE ST 468 N JEFFERSON ST 2559 W MAYPOLE AVE 18 N CAMPBELL AVE 943 N HOMAN AVE 3148 W LAKE ST 2514 W MADISON ST | Owned by City - | RT-4 RT-4 RS-3 RM-5 RT-4 DS-5 M1-1 M1-1 RS-3 M1-3 C2-2 | 27 EAST GARFIELD PARK 27 EAST GARFIELD PARK 27 HUMBOLDT PARK 27 NEAR WEST SIDE 27 EAST GARFIELD PARK 27 WEST TOWN 27 NEAR WEST SIDE 27 NEAR WEST SIDE 27 HUMBOLDT PARK 27 EAST GARFIELD PARK 27 EAST GARFIELD PARK 27 NEAR WEST SIDE | Unverified - Partially Verified - Unverified - Partially Verified - Partially Verified Partially Verified Partially Verified Unverified - Partially Verified - Partially Verified - Partially Verified Partially Verified | 3/11/1965 - 7/9/2018 - 5/16/1966 - - 2/27/1980 - 2/8/1982 - |
| -04-420-010-0000 -13-108-043-0000 -13-108-043-0000 -13-116-300-0000 -02-330-029-0000 -17-102-040-0000 -13-109-046-0000 -09-107-004-0000 -12-419-009-0000 -12-419-009-0000 -12-423-021-0000 -12-427-031-0000 -12-427-041-0000 -12-312-010-0000 -12-313-009-13-0000 | 325 W WENDELL ST 2912 W WILCOX ST 2938 W JACKSON BLVD 832 N LAWNDALE AVE 1414 W MONROE ST 2813 W MONROE ST 468 N JEFFERSON ST 2559 W MAYPOLE AVE 18 N CAMPBELL AVE 943 N HOMAN AVE 3148 W LAKE ST 2514 W MADISON ST 2827 W MONROE ST | Owned by City | RT-4 RT-4 RS-3 RM-5 RT-4 DS-5 M1-1 M1-1 RS-3 M1-3 C2-2 RT-4 | 27 EAST GARFIELD PARK 27 EAST GARFIELD PARK 27 HUMBOLDT PARK 27 NEAR WEST SIDE 27 EAST GARFIELD PARK 27 WEST TOWN 27 NEAR WEST SIDE 27 HUMBOLDT PARK 27 EAST GARFIELD PARK 27 EAST GARFIELD PARK 27 EAST GARFIELD PARK 27 NEAR WEST SIDE 27 EAST GARFIELD PARK 27 EAST GARFIELD PARK | Unverified - Partially Verified - Partially Verified - Partially Verified - Partially Verified Partially Verified Partially Verified Unverified - Partially Verified - Partially Verified Partially Verified Partially Verified Partially Verified | 3/11/1965 - 7/9/2018 - 5/16/1966 - - 2/27/1980 - 2/8/1982 - |
| -04-420-010-000 -13-116-030-000 -13-116-030-0000 -02-330-029-0000 -13-109-046-0000 -13-109-046-0000 -12-419-009-0000 -12-427-056-0000 -02-423-021-0000 -12-320-10000 -12-427-041-0000 -13-109-013-0000 -13-109-013-0000 -13-109-013-0000 -13-109-013-0000 -12-330-0000 -12-330-0000 -12-330-0000 | 325 W WENDELL ST 2912 W WILCOX ST 2938 W JACKSON BLVD 832 N LAWNDALE AVE 1414 W MONROE ST 2813 W MONROE ST 468 N JEFFERSON ST 2559 W MAYPOLE AVE 18 N CAMPBELL AVE 943 N HOMAN AVE 3148 W LAKE ST 2514 W MADISON ST 2827 W MONROE ST 1816 W WALNUT ST | Owned by City | RT-4 RT-4 RS-3 RM-5 RT-4 DS-5 M1-1 M1-1 RS-3 M1-3 C2-2 RT-4 PMD 4 | 27 EAST GARFIELD PARK 27 EAST GARFIELD PARK 27 HUMBOLDT PARK 27 NEAR WEST SIDE 27 EAST GARFIELD PARK 27 WEST TOWN 27 NEAR WEST SIDE 27 NEAR WEST SIDE 27 NEAR WEST SIDE 27 HEAR WEST SIDE 27 HEAR WEST SIDE 27 HUMBOLDT PARK 27 EAST GARFIELD PARK 27 NEAR WEST SIDE 27 EAST GARFIELD PARK 27 NEAR WEST SIDE 27 EAST GARFIELD PARK 27 NEAR WEST SIDE | Unverified - Partially Verified - Partially Verified - Partially Verified - Partially Verified Partially Verified Partially Verified Unverified - Partially Verified - Partially Verified Partially Verified Partially Verified Partially Verified Partially Verified Partially Verified | 3/11/1965 - 7/9/2018 - 5/16/1966 - - 2/27/1980 - 2/8/1982 - 12/27/1979 - |
| -04-420-010-0000 -13-116-030-0000 -13-116-030-0000 -02-330-029-0000 -17-102-040-0000 -13-109-046-0000 -09-107-004-0000 -12-419-009-0000 -12-419-009-0000 -12-412-010-0000 -12-312-010-0000 -12-312-010-0000 -12-312-010-0000 -13-3109-013-0000 -13-1109-013-0000 -13-1109-013-0000 -13-112-330-045-0000 -08-218-025-0000 | 325 W WENDELL ST 2912 W WILCOX ST 2938 W JACKSON BLVD 832 N LAWNDALE AVE 1414 W MONROE ST 2813 W MONROE ST 468 N JEFFERSON ST 2559 W MAYPOLE AVE 18 N CAMPBELL AVE 943 N HOMAN AVE 3148 W LAKE ST 2514 W MADISON ST 2827 W MONROE ST 1816 W WALNUT ST 2914 W MADISON ST | Owned by City | RT-4 RT-4 RS-3 RM-5 RT-4 DS-5 M1-1 M1-1 RS-3 M1-3 C2-2 RT-4 PMD 4 C1-2 | 27 EAST GARFIELD PARK 27 EAST GARRIELD PARK 27 HUMBOLDT PARK 27 NEAR WEST SIDE 27 EAST GARFIELD PARK 27 WEST TOWN 27 NEAR WEST SIDE 27 NEAR WEST SIDE 27 NEAR WEST SIDE 27 HUMBOLDT PARK 27 EAST GARFIELD PARK 27 NEAR WEST SIDE 27 EAST GARFIELD PARK | Unverified - Partially Verified - | 3/11/1965 - 7/9/2018 - 5/16/1966 - - 2/27/1980 - 2/8/1982 - 12/27/1979 - |
| -04-420-010-0000 -13-13-08-043-0000 -13-13-16-030-0000 -02-330-029-0000 -17-102-040-0000 -13-109-046-0000 -09-107-004-0000 -12-419-009-0000 -12-419-009-0000 -12-419-009-0000 -12-312-011-0000 -12-312-011-0000 -12-312-011-0000 -13-3109-013-0000 -07-409-039-0000 -12-33-0045-0000 -08-218-025-0000 -12-312-0000 | 325 W WENDELL ST 2912 W WILCOX ST 2938 W JACKSON BLVD 832 N LAWNDALE AVE 1414 W MONROE ST 2813 W MONROE ST 468 N JEFFERSON ST 2559 W MAYPOLE AVE 118 N CAMPBELL AVE 943 N HOMAN AVE 3148 W LAKE ST 2514 W MADDISON ST 2827 W MONROE ST 1816 W WALNUT ST 2914 W WALDISON ST 1014 W ERIE ST | Owned by City | RT-4 RT-4 RS-3 RM-5 RT-4 DS-5 M1-1 M1-1 RS-3 M1-3 C2-2 RT-4 PMD 4 C1-2 B2-5 | 27 EAST GARFIELD PARK 27 EAST GARFIELD PARK 27 HUMBOLDT PARK 27 NEAR WEST SIDE 27 EAST GARFIELD PARK 27 WEST TOWN 27 NEAR WEST SIDE 27 NEAR WEST SIDE 27 HUMBOLDT PARK 27 EAST GARFIELD PARK 27 NEAR WEST SIDE 27 EAST GARFIELD PARK 27 WEST TOWN | Unverified - Partially Verified - | 3/11/1965 - 7/9/2018 - 5/16/1966 - 2/27/1980 - 2/8/1982 - 12/27/1979 - 3/24/1982 - |
| **P-04-420-010-0000 -i-13-116-030-0000 -i-13-116-030-0000 -i-02-330-029-0000 ***P-17-102-040-0000 -i-13-109-046-0000 -i-12-419-009-0000 -i-12-419-009-0000 -i-12-427-056-0000 -i-12-312-010-0000 -i-12-312-010-0000 -i-12-312-010-0000 -i-12-312-010-0000 -i-12-312-010-0000 -i-12-312-010-0000 -i-12-312-010-0000 -i-12-312-010-0000 -i-12-312-010-0000 -i-12-311-010-0000 -i-12-310-010-0000 -i-12-310-010-0000 -i-12-310-010-0000 -i-12-311-010-0000 -i-12-310-011-0000 | 325 W WENDELL ST 2912 W WILCOX ST 2938 W JACKSON BLVD 832 N LAWNDALE AVE 1414 W MONROE ST 2813 W MONROE ST 468 N JEFFERSON ST 2559 W MAYPOLE AVE 18 N CAMPBELL AVE 943 N HOMAN AVE 3148 W LAKE ST 2514 W MADISON ST 2827 W MONROE ST 1816 W WALNUT ST 2914 W MADISON ST 1914 W MADISON ST 1914 W MADISON ST 1915 W WALNUT ST 1914 W MADISON ST 1014 W ERIE ST 1014 W ERIE ST | Owned by City | RT-4 RT-4 RS-3 RM-5 RT-4 DS-5 M1-1 M1-1 RS-3 M1-3 C2-2 RT-4 PMD 4 C1-2 B2-5 M1-1 | 27 EAST GARFIELD PARK 27 EAST GARFIELD PARK 27 HUMBOLDT PARK 27 NEAR WEST SIDE 27 EAST GARFIELD PARK 27 WEST TOWN 27 NEAR WEST SIDE 27 NEAR WEST SIDE 27 NEAR WEST SIDE 27 HEAR WEST SIDE 27 HEAR WEST SIDE 27 HEAR WEST SIDE 27 EAST GARFIELD PARK 27 NEAR WEST SIDE 27 EAST GARFIELD PARK 27 NEAR WEST SIDE 27 EAST GARFIELD PARK 27 NEAR WEST SIDE 27 EAST GARFIELD PARK 27 WEST TOWN 27 NEAR WEST SIDE | Unverified - Partially Verified - Partially Verifie | 3/11/1965 - 7/9/2018 - 5/16/1966 2/27/1980 - 2/8/1982 - 12/27/1979 - 3/24/1982 - 8/6/1968 - |
| -04-420-010-0000 -13-116-030-0000 -13-116-030-0000 -02-330-029-0000 -17-102-040-0000 -13-119-040-0000 -12-419-009-0000 -12-419-009-0000 -12-419-009-0000 -12-412-010-0000 -12-312-010-0000 -12-312-010-0000 -13-310-013-0000 -07-409-039-0000 -13-13-130-013-0000 -08-218-025-0000 -13-13-110-013-0000 -07-419-005-0000 -13-13-111-012-10000 -13-111-012-10000 -13-111-012-10000 | 325 W WENDELL ST 2912 W WILCOX ST 2938 W JACKSON BLVD 832 N LAWNDALE AVE 1414 W MONROE ST 2813 W MONROE ST 468 N JEFFERSON ST 2559 W MAYPOLE AVE 18 N CAMPBELL AVE 943 N HOMAN AVE 3148 W LAKE ST 2514 W MADISON ST 2827 W MONROE ST 1816 W WALNUT ST 2914 W MEIE ST 2601 W MAYPOLE AVE 2852 W ADAMS ST | Owned by City | RT-4 RT-4 RS-3 RM-5 RT-4 DS-5 M1-1 M1-1 RS-3 M1-3 C2-2 RT-4 PMD 4 C1-2 B2-5 M1-1 RT-4 | 27 EAST GARFIELD PARK 27 EAST GARRIELD PARK 27 HUMBOLDT PARK 27 NEAR WEST SIDE 27 EAST GARFIELD PARK 27 WEST TOWN 27 NEAR WEST SIDE 27 NEAR WEST SIDE 27 HUMBOLDT PARK 27 NEAR WEST SIDE 27 EAST GARFIELD PARK 27 NEAR WEST SIDE 27 EAST GARFIELD PARK 27 NEAR WEST SIDE 27 EAST GARFIELD PARK 27 WEAR WEST SIDE 27 EAST GARFIELD PARK 27 WEST TOWN 27 NEAR WEST SIDE 27 EAST GARFIELD PARK 27 WEST TOWN 27 NEAR WEST SIDE 27 EAST GARFIELD PARK 27 WEST TOWN 27 NEAR WEST SIDE 27 EAST GARFIELD PARK | Unverified - Partially Verified - | 3/11/1965 - 7/9/2018 - 5/16/1966 2/27/1980 - 2/8/1982 - 12/27/1979 - 3/24/1982 - 8/6/1968 - |
| -04-420-010-0000 -1-3-108-043-0000 -1-3-116-030-0000 -1-3-116-030-0000 -1-3-109-046-0000 -1-3-109-046-0000 -1-3-109-046-0000 -1-2-419-009-0000 -1-2-419-009-0000 -1-2-427-056-0000 -1-2-310-10-0000 -1-2-310-10-0000 -1-2-310-0000 -1-2-310-0000 -1-3-310-0000 -1-3-310-0000 -1-3-310-0000 -1-3-310-0000 -1-3-310-0000 -1-3-310-0000 -1-3-310-0000 -1-3-310-0000 -1-3-310-0000 -1-3-310-0000 -1-3-310-0000 -1-3-310-0000 -1-3-310-0000 -1-3-310-0000 -1-3-310-4016-0000 | 325 W WENDELL ST 2912 W WILCOX ST 2938 W JACKSON BLVD 832 N LAWNDALE AVE 1414 W MONROE ST 2813 W MONROE ST 468 N JEFFERSON ST 2559 W MAYPOLE AVE 18 N CAMPBELL AVE 943 N HOMAN AVE 3148 W LAKE ST 2514 W MADISON ST 2827 W MONROE ST 1816 W WALNUT ST 2914 W MADISON ST 1014 W ERIE ST 2601 W MAYPOLE AVE 2852 W ADAMS ST 1625 W WASHINGTON BLVD 2122 W MADISON ST | Owned by City | RT-4 RT-4 RS-3 RM-5 RT-4 DS-5 RT-4 DS-5 M1-1 M1-1 RS-3 C2-2 RT-4 PMD 4 C1-2 B2-5 M1-1 RT-4 RT-4 RM-5 RT-4 RM-5 RT-4 | 27 EAST GARFIELD PARK 27 EAST GARFIELD PARK 27 HUMBOLDT PARK 27 NEAR WEST SIDE 27 EAST GARFIELD PARK 27 WEST TOWN 27 NEAR WEST SIDE 27 NEAR WEST SIDE 27 NEAR WEST SIDE 27 HUMBOLDT PARK 27 EAST GARFIELD PARK 27 NEAR WEST SIDE 27 EAST GARFIELD PARK 27 NEAR WEST SIDE 27 EAST GARFIELD PARK 27 NEAR WEST SIDE 27 EAST GARFIELD PARK 27 WEST TOWN 27 NEAR WEST SIDE 27 EAST GARFIELD PARK 27 WEST TOWN 27 NEAR WEST SIDE 27 EAST GARFIELD PARK 27 WEST TOWN 27 NEAR WEST SIDE 27 EAST GARFIELD PARK 27 NEAR WEST SIDE | Unverified - Partially Verified - | 3/11/1965 - 7/9/2018 - 5/16/1966 2/27/1980 - 2/8/1982 - 12/27/1979 - 3/24/1982 - 8/6/1968 - |
| -04-420-010-0000 -13-116-030-0000 -13-116-030-0000 -02-330-029-0000 -17-102-040-0000 -13-109-046-0000 -09-107-004-0000 -12-419-009-0000 -12-419-009-0000 -12-419-009-0000 -12-419-009-0000 -12-312-010-0000 -12-312-010-0000 -13-3109-013-0000 -07-409-039-0000 -13-3109-013-0000 -08-218-025-0000 -13-31-310-010-0000 -13-31-3110-010-0000 -07-409-039-0000 -13-31-3110-010-0000 -13-31-3110-010-0000 -13-31-310-010-0000 -13-31-310-010-0000 -13-31-310-0000 | 325 W WENDELL ST 2912 W WILCOX ST 2938 W JACKSON BLVD 832 N LAWNDALE AVE 1414 W MONROE ST 2813 W MONROE ST 468 N JEFFERSON ST 2559 W MAYPOLE AVE 18 N CAMPBELL AVE 943 N HOMAN AVE 3148 W LAKE ST 2514 W MADISON ST 2827 W MONROE ST 1816 W WALNUT ST 2914 W MADISON ST 1014 W ERIE ST 2601 W MAYPOLE AVE 2852 W ADAMS ST 1625 W WASHINGTON BLVD 2122 W MADISON ST 2948 W FIFTH AVE 2948 W FIFTH AVE 2103 W MADISON ST | Owned by City | RT-4 RT-4 RS-3 RM-5 RT-4 DS-5 M1-1 M1-1 RS-3 M1-3 C2-2 RT-4 PMD 4 C1-2 B2-5 M1-1 RT-4 RM-5 RT-4 RM-5 RT-4 RM-5 RT-4 RM-5 | 27 EAST GARFIELD PARK 27 EAST GARFIELD PARK 27 HUMBOLDT PARK 27 HUMBOLDT PARK 27 NEAR WEST SIDE 27 EAST GARFIELD PARK 27 WEST TOWN 27 NEAR WEST SIDE 27 NEAR WEST SIDE 27 HUMBOLDT PARK 27 EAST GARFIELD PARK 27 NEAR WEST SIDE 27 EAST GARFIELD PARK 27 NEAR WEST SIDE 27 EAST GARFIELD PARK 27 NEAR WEST SIDE 27 EAST GARFIELD PARK 27 WEST TOWN 27 NEAR WEST SIDE 27 EAST GARFIELD PARK 27 WEST TOWN 27 NEAR WEST SIDE 27 EAST GARFIELD PARK 27 NEAR WEST SIDE 27 EAST GARFIELD PARK 27 NEAR WEST SIDE 27 EAST GARFIELD PARK 27 NEAR WEST SIDE | Unverified - Partially Verified - Partially - Partially Verified - Partially - Pa | 3/11/1965 - 7/9/2018 - 5/16/1966 - 2/27/1980 - 2/8/1982 - 12/27/1979 - 3/24/1982 - 8/6/1968 - 9/1/1971 - |
| 7-04-420-010-0000 5-13-116-030-0000 5-13-116-030-0000 5-02-330-029-0000 7-17-102-040-0000 5-13-119-030-0000 5-12-319-030-0000 5-12-319-030-0000 5-12-319-030-0000 5-12-312-010-0000 5-12-312-010-0000 5-12-312-010-0000 5-13-31-030-0000 5-13-31-030-0000 5-13-31-030-0000 5-13-31-300-0000 5-13-31-300-0000 5-13-31-300-0000 5-13-31-300-0000 5-13-31-310-0000 7-07-430-015-0000 7-13-31-10-010-0000 7-13-31-10-0000 7-13-31-10-0000 7-13-31-10-0000 7-13-31-10-0010 | 325 W WENDELL ST 2912 W WILCOX ST 2938 W JACKSON BLVD 832 N LAWNDALE AVE 1414 W MONROE ST 2813 W MONROE ST 468 N JEFFERSON ST 2559 W MAYPOLE AVE 18 N CAMPBELL AVE 943 N HOMAN AVE 3148 W LAKE ST 2514 W MADISON ST 2827 W MONROE ST 1816 W WALNUT ST 2914 W MADISON ST 1014 W ERIE ST 2601 W MAYPOLE AVE 2852 W ADAMS ST 1625 W WASHINGTON BLVD 2122 W MADISON ST | Owned by City | RT-4 RT-4 RS-3 RM-5 RT-4 DS-5 RT-4 DS-5 M1-1 M1-1 RS-3 C2-2 RT-4 PMD 4 C1-2 B2-5 M1-1 RT-4 RT-4 RM-5 RT-4 RM-5 RT-4 | 27 EAST GARFIELD PARK 27 EAST GARRIELD PARK 27 HAMBOLDT PARK 27 NEAR WEST SIDE 27 EAST GARFIELD PARK 27 WEST TOWN 27 NEAR WEST SIDE 27 NEAR WEST SIDE 27 HAMBOLDT PARK 27 HEAR WEST SIDE 27 HAMBOLDT PARK 27 NEAR WEST SIDE 27 EAST GARFIELD PARK 27 NEAR WEST SIDE 27 EAST GARFIELD PARK 27 WEAR WEST SIDE 28 EAST GARFIELD PARK 27 WEAR WEST SIDE 27 EAST GARFIELD PARK 27 NEAR WEST SIDE 27 EAST GARFIELD PARK | Unverified - Partially Verified - Unverified - Unverified - Unverified - Unverified - Verified | 3/11/1965 - 7/9/2018 - 5/16/1966 2/27/1980 - 2/8/1982 - 12/27/1979 - 3/24/1982 - 8/6/1968 - 9/1/1971 - |
| 7-04-420-010-0000 5-13-116-030-0000 5-13-116-030-0000 5-02-330-029-0000 7-17-102-040-0000 5-13-109-046-0000 5-13-109-046-0000 5-12-419-009-0000 5-12-427-056-0000 5-12-427-056-0000 5-12-427-041-0000 5-12-427-041-0000 5-12-430-041-0000 5-12-430-041-0000 5-12-419-0000 5-12-419-0000 5-12-419-0000 5-12-419-0000 7-08-218-025-0000 5-13-110-021-0000 7-18-102-0000 7-18-102-0000 7-18-102-007-0000 5-13-110-015-0000 7-18-102-007-0000 5-13-110-015-0000 7-18-102-015-0000 | 325 W WENDELL ST 2912 W WILCOX ST 2938 W JACKSON BLVD 832 N LAWNDALE AVE 1414 W MONROE ST 2813 W MONROE ST 468 N JEFFERSON ST 2559 W MAYPOLE AVE 18 N CAMPBELL AVE 943 N HOMAN AVE 3148 W LAKE ST 2514 W MADISON ST 2827 W MONROE ST 1816 W WALNUT ST 2914 W MONSOE ST 1014 W ERIE ST 2601 W MAYPOLE AVE 2852 W ADAMS ST 1625 W WASHINGTON BLVD 2122 W MADISON ST 2948 W FIFTH AVE 2103 W MADISON ST 115 S CALIFORNIA AVE 1714 W ADAMS ST | Owned by City | RT-4 RT-4 RT-4 RS-3 RM-5 RT-6 DS-5 M1-1 M1-1 RS-3 M1-3 C2-2 RT-4 PMID 4 C1-2 B2-5 M1-1 RT-4 RT-4 RT-4 RT-4 RT-4 RT-4 RT-4 RT-4 | 27 EAST GARFIELD PARK 27 EAST GARFIELD PARK 27 HUMBOLDT PARK 27 NEAR WEST SIDE 27 EAST GARFIELD PARK 27 WEST TOWN 27 NEAR WEST SIDE 27 HUMBOLDT PARK 27 EAST GARFIELD PARK 27 EAST GARFIELD PARK 27 EAST GARFIELD PARK 27 NEAR WEST SIDE 27 EAST GARFIELD PARK 27 WEAR WEST SIDE 27 EAST GARFIELD PARK 27 WEST TOWN 27 NEAR WEST SIDE 27 EAST GARFIELD PARK 27 WEST TOWN 27 NEAR WEST SIDE 27 EAST GARFIELD PARK 27 NEAR WEST SIDE | Unverified - Partially Verified - Unverified - Verified - Ve | 3/11/1965 - 7/9/2018 - 5/16/1966 2/27/1980 - 2/8/1982 - 12/27/1979 - 3/24/1982 - 8/6/1968 - 9/1/1971 - |
| 7-04-420-010-0000 6-13-108-043-0000 6-13-116-030-0000 6-02-330-029-0000 7-17-102-040-0000 6-13-109-040-0000 6-13-109-040-0000 6-13-109-040-0000 6-13-2419-009-0000 6-12-419-009-0000 6-12-312-010-0000 6-13-312-010-0000 6-13-312-010-0000 6-13-310-013-0000 7-07-409-039-0000 6-13-310-013-0000 7-07-409-039-0000 6-13-310-013-0000 7-18-102-007-0000 6-13-110-010-0000 7-18-102-007-0000 6-13-104-016-0000 7-18-102-015-0000 7-18-102-015-0000 7-18-102-015-0000 7-18-102-015-0000 7-18-102-015-0000 7-18-102-015-0000 7-18-102-015-0000 7-18-102-015-0000 7-18-102-015-0000 7-18-102-015-0000 7-18-102-015-0000 7-18-102-015-0000 7-18-102-015-0000 7-18-102-015-0000 7-18-102-015-0000 7-18-102-015-0000 7-18-102-015-0000 | 325 W WENDELL ST 2912 W WILCOX ST 2938 W JACKSON BLVD 832 N LAWNDALE AVE 1414 W MONROE ST 2813 W MONROE ST 468 N JEFFERSON ST 2559 W MAYPOLE AVE 18 N CAMPBELL AVE 943 N HOMAN AVE 3148 W LAKE ST 2514 W MADISON ST 2827 W MONROE ST 1816 W WALNUT ST 2914 W MADISON ST 1014 W ERIE ST 2601 W MAYPOLE AVE 2852 W ADAMS ST 1625 W WASHINGTON BLVD 2122 W MADISON ST 12948 W FIFTH AVE 2103 W MADISON ST 115 S CALIFORNIA AVE 1714 W ADAMS ST 115 S CALIFORNIA AVE 1714 W ADAMS ST | Owned by City | RT-4 RT-4 RS-3 RM-5 RT-4 DS-5 M1-1 M1-1 RS-3 M1-3 C2-2 RT-4 PMD 4 C1-2 B2-5 M1-1 RT-4 RM-5 RT-4 RT-4 RT-4 RT-4 RT-4 RT-4 RT-4 RT-4 | 27 EAST GARFIELD PARK 27 EAST GARFIELD PARK 27 HUMBOLDT PARK 27 HUMBOLDT PARK 27 NEAR WEST SIDE 27 EAST GARFIELD PARK 27 WEST TOWN 27 NEAR WEST SIDE 27 NEAR WEST SIDE 27 HUMBOLDT PARK 27 EAST GARFIELD PARK 27 NEAR WEST SIDE 27 EAST GARFIELD PARK 27 NEAR WEST SIDE 27 EAST GARFIELD PARK 27 NEAR WEST SIDE 27 EAST GARFIELD PARK 27 WEST TOWN 27 NEAR WEST SIDE 27 EAST GARFIELD PARK 27 WEST TOWN 27 NEAR WEST SIDE 27 EAST GARFIELD PARK 27 NEAR WEST SIDE | Unverified - Partially Verified - Unverified - Unverified - Unverified - Unverified - Partially Verified - Partial | 3/11/1965 - 7/9/2018 - 5/16/1966 - 2/27/1980 - 2/8/1982 - 12/27/1979 - 3/24/1982 - 8/6/1968 - 9/1/1971 - 7/31/1978 - |
| **P-04-420-010-0000 -i-13-116-030-0000 -i-13-116-030-0000 -i-13-108-030-029-0000 **P-17-102-040-0000 -i-13-109-046-0000 -i-13-109-046-0000 -i-12-419-009-0000 -i-12-427-056-0000 -i-12-427-056-0000 -i-12-427-041-0000 -i-12-427-041-0000 -i-13-109-013-0000 -i-12-430-010-0000 -i-13-109-013-0000 -i-13-111-021-0000 -i-13-109-013-0000 -i-13-111-021-0000 -i-13-109-013-0000 -i-13-111-021-0000 -i-13-109-013-0000 -i-13-109-013-0000 -i-13-109-013-0000 -i-13-109-013-0000 -i-13-109-013-0000 -i-13-109-013-0000 -i-13-109-013-0000 -i-13-111-021-0000 -i-13-109-013-0000 -i-13-111-021-0000 -i-13-111-021-0000 -i-13-111-021-0000 -i-13-111-021-0000 -i-13-111-021-0000 -i-13-111-021-0000 | 325 W WENDELL ST 2912 W WILCOX ST 2938 W JACKSON BLVD 832 N LAWNDALE AVE 1414 W MONROE ST 468 N JEFFERSON ST 2559 W MAYPOLE AVE 18 N CAMPBELL AVE 943 N HOMAN AVE 3148 W LAKE ST 2514 W MADISON ST 2827 W MONROE ST 1816 W WALNUT ST 2914 W MADISON ST 1014 W ENE ST 2601 W MAYPOLE AVE 2852 W ADAMS ST 1625 W WASHINGTON BLVD 2122 W MADISON ST 2948 W FIFTH AVE 2103 W MADISON ST 115 S CALIFORNIA AVE 1714 W ADAMS ST 210 S BELL AVE 2856 W ADAMS ST | Owned by City | RT-4 RT-4 RS-3 RM-5 RT-4 DS-5 M1-1 M1-1 RS-3 M1-3 C2-2 RT-4 PMD 4 C1-2 B2-5 M1-1 RT-4 RT-4 RT-4 RT-5 RT-4 B1-3 B3-2 C1-3 RM-5 RT-4 | 27 EAST GARFIELD PARK 27 EAST GARRIELD PARK 27 HAMBOLDT PARK 27 NEAR WEST SIDE 27 EAST GARRIELD PARK 27 NEAR WEST SIDE 27 EAST GARRIELD PARK 27 WEST TOWN 27 NEAR WEST SIDE 27 NEAR WEST SIDE 27 HAMBOLDT PARK 27 NEAR WEST SIDE 27 HAMBOLDT PARK 27 NEAR WEST SIDE 27 EAST GARFIELD PARK 27 NEAR WEST SIDE 27 EAST GARRIELD PARK 27 WEST TOWN 27 NEAR WEST SIDE 27 EAST GARRIELD PARK 27 NEAR WEST SIDE | Unverified - Partially Verified - Unverified - Unverified - Unverified - Partially Verified - | 3/11/1965 - 7/9/2018 - 5/16/1966 2/27/1980 - 2/8/1982 - 12/27/1979 - 3/24/1982 - 8/6/1968 - 9/1/1971 - |
| 7-05-412-005-0000 7-05-412-005-0000 6-13-116-030-0000 6-13-116-030-0000 6-13-116-030-0000 6-13-109-040-0000 6-13-109-040-0000 6-13-109-040-0000 6-13-109-040-0000 6-12-419-009-0000 6-12-419-009-0000 6-12-419-0000 6-12-419-0000 6-12-419-0010-0000 6-12-419-0010-0000 6-12-419-0010-0000 6-12-419-0010-0000 6-12-419-005-0000 6-12-419-005-0000 6-13-111-021-00000 7-18-102-0010-0000 7-18-102-0010-0000 7-18-102-0010-0000 7-18-102-0010-0000 7-18-101-00000 7-18-101-00000 7-18-101-00000 7-18-101-00000 7-18-101-00000 7-18-101-00000 7-18-101-00000 7-18-101-00000 7-18-101-00000 7-18-101-00000 7-18-101-00000 7-18-101-00000 7-18-101-00000 7-18-101-000000 7-18-101-000000 7-18-101-000000 7-18-101-0000000 7-18-101-0000000 7-18-101-00000000 7-18-101-00000000 7-18-101-000000000 7-18-101-0000000000000000000000000000000 | 325 W WENDELL ST 2912 W WILCOX ST 2938 W JACKSON BLVD 832 N LAWNDALE AVE 1414 W MONROE ST 2813 W MONROE ST 468 N JEFFERSON ST 2559 W MAYPOLE AVE 18 N CAMPBELL AVE 943 N HOMAN AVE 3148 W LAKE ST 2514 W MADISON ST 2827 W MONROE ST 1816 W WALNUT ST 2914 W MADISON ST 1014 W ERIE ST 2601 W MAYPOLE AVE 2852 W ADAMS ST 1625 W WASHINGTON BLVD 2122 W MADISON ST 12948 W FIFTH AVE 2103 W MADISON ST 115 S CALIFORNIA AVE 1714 W ADAMS ST 115 S CALIFORNIA AVE 1714 W ADAMS ST | Owned by City | RT-4 RT-4 RS-3 RM-5 RT-4 DS-5 M1-1 M1-1 RS-3 M1-3 C2-2 RT-4 PMD 4 C1-2 B2-5 M1-1 RT-4 RM-5 RT-4 RT-4 RT-4 RT-4 RT-4 RT-4 RT-4 RT-4 | 27 EAST GARFIELD PARK 27 EAST GARFIELD PARK 27 HUMBOLDT PARK 27 HUMBOLDT PARK 27 NEAR WEST SIDE 27 EAST GARFIELD PARK 27 WEST TOWN 27 NEAR WEST SIDE 27 NEAR WEST SIDE 27 HUMBOLDT PARK 27 EAST GARFIELD PARK 27 NEAR WEST SIDE 27 EAST GARFIELD PARK 27 NEAR WEST SIDE 27 EAST GARFIELD PARK 27 NEAR WEST SIDE 27 EAST GARFIELD PARK 27 WEST TOWN 27 NEAR WEST SIDE 27 EAST GARFIELD PARK 27 WEST TOWN 27 NEAR WEST SIDE 27 EAST GARFIELD PARK 27 NEAR WEST SIDE | Unverified - Partially Verified - Unverified - Unverified - Unverified - Unverified - Partially Verified - Partial | 3/11/1965 - 7/9/2018 - 5/16/1966 - 2/27/1980 - 2/8/1982 - 12/27/1979 - 3/24/1982 - 8/6/1968 - 9/1/1971 - 7/31/1978 - |

| 17-09-107-006-0000 | 460 N JEFFERSON ST | Owned by City - | DS-5 | 27 WEST TOWN | Partially Verified | 7/9/2018 - |
|------------------------------------------|----------------------------------------------|------------------------------------|---------------|------------------------------------------------|------------------------------------------|------------------------------|
| 17-18-102-020-0000 | 21 S LEAVITT ST 2920 W MADISON ST | Owned by City - Owned by City - | RM-5 C1-2 | 27 NEAR WEST SIDE 27 EAST GARFIELD PARK | Partially Verified - | 12/14/1072 |
| 16-12-330-037-0000 16-12-312-009-0000 | 3152 W LAKE ST | Owned by City - Owned by City - | C1-2 C1-3 | 27 EAST GARFIELD PARK 27 EAST GARFIELD PARK | Partially Verified Partially Verified | 12/14/1973 - 12/14/1973 - |
| 16-12-323-006-0000 | 129 N MOZART ST | Owned by City - | M1-2 | 27 EAST GARFIELD PARK | Partially Verified | 4/13/1976 - |
| 16-13-108-006-0000 | 2955 W FIFTH AVE | Owned by City - | C1-2 | 27 EAST GARFIELD PARK | Partially Verified | 9/6/1977 - |
| 16-12-423-063-0000 | 2563 W WASHINGTON BLVD | Owned by City - | M1-1 | 27 NEAR WEST SIDE | Partially Verified | 7/27/1973 - |
| 16-02-330-002-0000 | 855 N RIDGEWAY AVE | Owned by City - | RS-3 | 27 HUMBOLDT PARK | Unverified - | = |
| 16-12-415-028-0000 | 2665 W LAKE ST | Owned by City - | M1-2 | 27 EAST GARFIELD PARK | Partially Verified | 12/6/1979 - |
| 17-09-107-005-0000 | 464 N JEFFERSON ST | Owned by City - | DS-5 | 27 WEST TOWN | Partially Verified | 7/9/2018 - |
| 17-04-420-022-0000 | 316 W OAK ST | Owned by City - | PD 477 | 27 NEAR NORTH SIDE | Partially Verified - | = |
| 16-12-314-025-0000 | 219 N SACRAMENTO BLVD | Owned by City - Owned by City - | M1-2 | 27 EAST GARFIELD PARK | Unverified - | - |
| 16-13-121-007-0000 16-02-324-001-0000 | 2943 W JACKSON BLVD 959 N MONTICELLO AVE | | RT-4 B1-1 | 27 EAST GARFIELD PARK 27 HUMBOLDT PARK | Unverified - | = |
| 16-02-324-001-0000 | 2922 W MADISON ST | Owned by City - Owned by City - | C1-2 | 27 EAST GARFIELD PARK | Unverified - Partially Verified | 10/5/1978 - |
| 16-11-411-067-0000 | 3328 W LAKE ST | Owned by City - | M1-3 | 28 EAST GARFIELD PARK | Unverified - | 10/3/1378 - |
| 16-10-411-021-0000 | 4040 W MAYPOLE AVE | Owned by City - | RT-4 | 28 WEST GARFIELD PARK | Verified | 5/13/2011 - |
| 16-11-410-034-0000 | 3428 W LAKE ST | Owned by City - | M1-3 | 28 EAST GARFIELD PARK | Unverified - | - |
| 16-11-411-010-0000 | 3337 W WALNUT ST | Owned by City - | RT-4 | 28 EAST GARFIELD PARK | Unverified - | = |
| 16-11-407-050-0000 | 3400 W WALNUT ST | Owned by City - | RT-4 | 28 EAST GARFIELD PARK | Unverified - | = |
| 16-10-405-036-0000 | 4220 W LAKE ST | Owned by City - | PMD 9 | 28 WEST GARFIELD PARK | Unverified - | - |
| 16-11-305-020-0000 | 254 N HARDING AVE | Owned by City - | M1-2 | 28 WEST GARFIELD PARK | Unverified - | - |
| 16-10-410-022-0000 | 4158 W MAYPOLE AVE | Owned by City - | RT-4 | 28 WEST GARFIELD PARK | Partially Verified | 5/9/1978 - |
| 16-11-411-062-0000 | 3344 W LAKE ST | Owned by City - | B3-3 | 28 EAST GARFIELD PARK | Unverified - | - |
| 16-11-411-064-0000 16-13-107-044-0000 | 3338 W LAKE ST 3116 W FIFTH AVE | Owned by City - | M1-3 C1-3 | 28 EAST GARFIELD PARK 28 EAST GARFIELD PARK | Unverified - Unverified - | = |
| 16-10-103-028-0000 | 4644 W HURON ST | Owned by City - Owned by City - | M1-1 | 28 AUSTIN | Unverified - | - |
| 16-13-329-032-0000 | 2920 W ROOSEVELT RD | Owned by City - | C1-3 | 28 NORTH LAWNDALE | Verified | 9/27/2000 - |
| 16-13-404-034-0000 | 2722 W LEXINGTON ST | Owned by City - | RT-4 | 28 EAST GARFIELD PARK | Unverified - | 5/27/2000 |
| 16-14-215-008-0000 | 3441 W FIFTH AVE | Owned by City - | PD 267 | 28 EAST GARFIELD PARK | Unverified - | - |
| 16-14-216-016-0000 | 3515 W FIFTH AVE | Owned by City - | B3-3 | 28 EAST GARFIELD PARK | Unverified - | - |
| 16-15-113-015-0000 | 4650 W GLADYS AVE | Owned by City - | RS-3 | 28 AUSTIN | Unverified - | = |
| 16-15-113-016-0000 | 4648 W GLADYS AVE | Owned by City - | RS-3 | 28 AUSTIN | Unverified - | - |
| 16-15-114-014-0000 | 4505 W ADAMS ST | Owned by City - | RT-4 | 28 WEST GARFIELD PARK | Unverified - | - |
| 16-15-116-001-0000 | 333 S CICERO AVE | Owned by City - | B3-2 | 28 AUSTIN | Unverified - | - |
| 16-16-205-019-0000 | 4849 W MONROE ST | Owned by City - | RS-3 | 28 AUSTIN | Unverified - | = |
| 16-14-219-011-0000 | 327 S HOMAN AVE | Owned by City - | RM-5 | 28 EAST GARFIELD PARK | Unverified - | - |
| 16-15-110-002-0000 | 4533 W WILCOX ST | Owned by City - | M1-2 | 28 WEST GARFIELD PARK | Unverified - | = |
| 16-16-211-020-0000 | 234 S CICERO AVE | Owned by City - Owned by City - | B3-2 RM-5 | 28 AUSTIN 28 WEST GARFIELD PARK | Unverified - Unverified - | = |
| 16-11-312-007-0000 16-12-328-009-0000 | 3843 W WASHINGTON BLVD 3133 W WARREN BLVD | Owned by City - | RM-5 | 28 EAST GARFIELD PARK | Unverified - | - |
| 16-11-414-033-0000 | 3322 W WARREN BLVD | Owned by City - | RM-5 | 28 EAST GARFIELD PARK | Partially Verified | 10/22/1979 - |
| 16-10-421-002-0000 | 131 N KARLOV AVE | Owned by City - | RT-4 | 28 WEST GARFIELD PARK | Unverified - | - |
| 16-11-308-010-0000 | 3837 W MAYPOLE AVE | Owned by City - | RM-5 | 28 WEST GARFIELD PARK | Partially Verified | 6/30/1976 - |
| 16-10-407-011-0000 | 4033 W CARROLL AVE | Owned by City - | M1-2 | 28 WEST GARFIELD PARK | Unverified - | - |
| 16-10-405-001-0000 | 4259 W CARROLL AVE | Owned by City - | RS-3 | 28 WEST GARFIELD PARK | Unverified - | = |
| 16-10-405-014-0000 | 4227 W CARROLL AVE | Owned by City - | RS-3 | 28 WEST GARFIELD PARK | Unverified - | - |
| 16-11-404-026-0000 | 3452 W FULTON BLVD | Owned by City - | RT-4 | 28 EAST GARFIELD PARK | Unverified - | - |
| 16-11-402-036-0000 | 3232 W CARROLL AVE | Owned by City - | M1-2 | 28 EAST GARFIELD PARK | Partially Verified | 12/15/1978 - |
| 16-14-208-022-0000 | 3500 W JACKSON BLVD | Owned by City - | RM-5 | 28 EAST GARFIELD PARK | Verified | 4/9/2001 - |
| 17-18-320-042-0000 | 2140 W OGDEN AVE | Owned by City Y | PD 30 | 28 NEAR WEST SIDE | Partially Verified - | - |
| 17-18-320-043-0000 | 2142 W OGDEN AVE 1350 S WASHTENAW AVE | Owned by City Y | PD 30 RT-4 | 28 NEAR WEST SIDE 28 NORTH LAWNDALE | Partially Verified - | - |
| 16-24-207-070-0000 16-15-124-006-0000 | 4447 W GLADYS AVE | Owned by City - Owned by City - | RT-4 | 28 WEST GARFIELD PARK | Unverified - Verified | 8/12/1985 - |
| 16-13-107-009-0000 | 3151 W MONROE ST | Owned by City - | RM-5 | 28 EAST GARFIELD PARK | Verified | 12/16/1974 - |
| 16-10-408-024-0000 | 4320 W MAYPOLE AVE | Owned by City - | RT-4 | 28 WEST GARFIELD PARK | Unverified - | - |
| 16-13-217-027-0000 | 2636 W GLADYS AVE | Owned by City - | M1-3 | 28 EAST GARFIELD PARK | Verified | 3/22/1991 - |
| 16-13-329-036-0000 | 2910 W ROOSEVELT RD | Owned by City - | C1-3 | 28 NORTH LAWNDALE | Verified | 11/9/1989 - |
| 16-09-424-002-0000 | 4853 W WEST END AVE | Owned by City - | RT-4 | 28 AUSTIN | Unverified - | = |
| 16-13-107-017-0000 | 3131 W MONROE ST | Owned by City - | RM-5 | 28 EAST GARFIELD PARK | Verified | 4/16/2001 - |
| 16-10-102-028-0000 | 4722 W HURON ST | Owned by City - | RS-3 | 28 AUSTIN | Unverified - | |
| 16-09-400-005-0000 | 5062 W LAKE ST | Owned by City - | PMD 9 | 28 AUSTIN | Partially Verified | 9/17/2003 - |
| 16-15-206-017-0000 16-13-412-017-0000 | 4119 W MONROE ST 2727 W POLK ST | Owned by City - | RT-4 RT-4 | 28 WEST GARFIELD PARK 28 EAST GARFIELD PARK | Verified Verified | 6/20/1997 - 5/25/1995 - |
| 16-15-218-022-0000 | 4158 W GLADYS AVE | Owned by City - Owned by City - | RT-4 | 28 WEST GARFIELD PARK | Verified | 9/17/2003 - |
| 16-09-400-002-0000 | 5108 W LAKE ST | Owned by City - | PMD 9 | 28 AUSTIN | Partially Verified | 12/18/2003 - |
| 16-13-328-027-0000 | 1136 S RICHMOND ST | Owned by City - | RT-4 | 28 NORTH LAWNDALE | Partially Verified | 8/31/1984 - |
| 16-13-102-014-0000 | 25 S WHIPPLE ST | Owned by City - | RT-4 | 28 EAST GARFIELD PARK | Unverified - | - |
| 16-13-102-024-0000 | 14 S SACRAMENTO BLVD | Owned by City - | RT-4 | 28 EAST GARFIELD PARK | Unverified - | = |
| 16-13-102-033-0000 | 32 S SACRAMENTO BLVD | Owned by City - | RT-4 | 28 EAST GARFIELD PARK | Unverified - | - |
| 16-13-330-024-0000 | 2846 W ROOSEVELT RD | Owned by City - | C1-3 | 28 NORTH LAWNDALE | Unverified - | - |
| 16-13-319-041-0000 | 912 S CALIFORNIA AVE | Owned by City - | C1-2 | 28 EAST GARFIELD PARK | Unverified - | = |
| 16-13-107-028-0000 | 3060 W FIFTH AVE | Owned by City - | RM-5 | 28 EAST GARFIELD PARK | Unverified - | - |
| 16-13-232-019-0000 16-13-101-028-0000 | 2538 W HARRISON ST 26 S WHIPPLE ST | Owned by City - Owned by City - | RT-4 RT-4 | 28 NEAR WEST SIDE 28 EAST GARFIELD PARK | Unverified - Unverified - | - |
| 16-13-328-026-0000 | 1132 S RICHMOND ST | Owned by City - | RT-4 | 28 NORTH LAWNDALE | Unverified - | |
| 16-13-102-010-0000 | 15 S WHIPPLE ST | Owned by City - | RT-4 | 28 EAST GARFIELD PARK | Unverified - | - - |
| 16-13-307-005-0000 | 2849 W FLOURNOY ST | Owned by City - | RT-4 | 28 EAST GARFIELD PARK | Unverified - | - |
| 16-13-307-006-0000 | 2845 W FLOURNOY ST | Owned by City - | RT-4 | 28 EAST GARFIELD PARK | Unverified - | - |
| 16-09-315-097-0000 | 131 N PINE AVE | Owned by City - | RT-4 | 28 AUSTIN | Verified | 10/5/2017 - |
| 16-15-206-031-0000 | 4138 W WILCOX ST | Owned by City - | RT-4 | 28 WEST GARFIELD PARK | Unverified - | - |
| 16-15-206-043-0000 | 4106 W WILCOX ST | Owned by City - | RT-4 | 28 WEST GARFIELD PARK | Unverified - | - |
| 16-14-108-003-0000 | 3933 W JACKSON BLVD | Owned by City - | RM-5 | 28 WEST GARFIELD PARK | Unverified - | - |
| 16-15-120-024-0000 | 325 S KILBOURN AVE | Owned by City - | RT-4 | 28 WEST GARFIELD PARK | Unverified - | = |
| 16-14-120-026-0000 16-15-129-005-0000 | 428 S CENTRAL PARK AVE 415 S KILBOURN AVE | Owned by City - | RS-3 RT-4 | 28 EAST GARFIELD PARK 28 WEST GARFIELD PARK | Unverified - | - |
| 16-13-114-004-0000 | 3059 W FIFTH AVE | Owned by City - Owned by City - | K1-4 C1-2 | 28 WEST GARFIELD PARK 28 EAST GARFIELD PARK | Unverified - Unverified - | - |
| 17-19-213-045-0000 | 1859 W HASTINGS ST | Owned by City - | PD 30 | 28 NEAR WEST SIDE | Verified | 10/14/1968 - |
| 16-11-410-030-0000 | 3440 W LAKE ST | Owned by City - | M1-3 | 28 EAST GARFIELD PARK | Unverified - | ,, -300 |
| 16-11-410-029-0000 | 3444 W LAKE ST | Owned by City - | M1-3 | 28 EAST GARFIELD PARK | Unverified - | - |
| 16-11-409-025-0000 | 3530 W LAKE ST | Owned by City - | M1-3 | 28 EAST GARFIELD PARK | Unverified - | - |
| 16-11-413-027-0000 | 3215 W MAYPOLE AVE | Owned by City - | RM-5 | 28 EAST GARFIELD PARK | Partially Verified | 8/6/1969 - |
| 16-11-411-012-0000 | 3333 W WALNUT ST | Owned by City - | RT-4 | 28 EAST GARFIELD PARK | Unverified - | - |
| 16-10-405-035-0000 | 4222 W LAKE ST | Owned by City - | PMD 9 | 28 WEST GARFIELD PARK | Unverified - | - |
| 16-11-306-009-0000 | 3862 W MAYPOLE AVE | Owned by City - | RM-5 | 28 WEST GARFIELD PARK | Unverified - | - |
| 16-11-411-063-0000 | 3342 W LAKE ST | Owned by City - | M1-3 | 28 EAST GARFIELD PARK | Unverified - | = |
| 16-11-411-065-0000 | 3336 W LAKE ST | Owned by City - | M1-3 | 28 EAST GARFIELD PARK | Unverified - | - |
| 16-09-402-009-0000 16-10-331-028-0000 | 4848 W LAKE ST 4430 W MADISON ST | Owned by City - Owned by City - | PMD 9 B3-2 | 28 AUSTIN 28 WEST GARFIELD PARK | Unverified - Unverified - | - |
| 16-10-331-028-0000 | 3322 W MAYPOLE AVE | Owned by City - | B3-2 RM-5 | 28 EAST GARFIELD PARK | Unverified - | - |
| 16-13-329-035-0000 | 2912 W ROOSEVELT RD | Owned by City - | C1-3 | 28 NORTH LAWNDALE | Verified | 1/12/1995 - |
| | | | | | | |
| | | | | | | |

| 16-15-113-019-0000 | 4640 W GLADYS AVE | Owned by City - | RS-3 | 28 AUSTIN | Unverified - | - |
|------------------------------------------|----------------------------------------------|------------------------------------|----------------|------------------------------------------------|------------------------------------------|----------------------------|
| 16-15-100-020-0000 | 4750 W MONROE ST | Owned by City - | RS-3 | 28 AUSTIN | Unverified - | Ē |
| 16-15-103-009-0000 | 4423 W MADISON ST | Owned by City - | B3-2 | 28 WEST GARFIELD PARK | Unverified - | Ē |
| 16-15-107-025-0000 16-11-415-012-0000 | 4458 W WILCOX ST 3321 W WARREN BLVD | Owned by City - Owned by City - | RT-4 RM-5 | 28 WEST GARFIELD PARK 28 EAST GARFIELD PARK | Unverified - Verified | 6/23/1999 - |
| 16-11-307-004-0000 | 3945 W MAYPOLE AVE | Owned by City - | B3-2 | 28 WEST GARFIELD PARK | Unverified - | -,, |
| 16-11-412-053-0000 | 3236 W MAYPOLE AVE | Owned by City - | RM-5 | 28 EAST GARFIELD PARK | Partially Verified | 7/9/2018 - |
| 16-11-305-025-0000 | 3936 W MAYPOLE AVE | Owned by City - | M1-2 | 28 WEST GARFIELD PARK | Unverified - | - |
| 16-11-400-001-0000 16-10-407-010-0000 | 353 N CENTRAL PARK AVE 4035 W CARROLL AVE | Owned by City - Owned by City - | RM-5 M1-2 | 28 EAST GARFIELD PARK 28 WEST GARFIELD PARK | Unverified - Unverified - | - |
| 16-10-405-010-0000 | 4235 W CARROLL AVE | Owned by City - | RS-3 | 28 WEST GARFIELD PARK | Unverified - | - |
| 16-10-405-013-0000 | 4229 W CARROLL AVE | Owned by City - | RS-3 | 28 WEST GARFIELD PARK | Unverified - | - |
| 16-10-405-019-0000 | 4213 W CARROLL AVE | Owned by City - | RS-3 | 28 WEST GARFIELD PARK | Unverified - | - |
| 16-10-401-027-0000 | 4238 W CARROLL AVE | Owned by City - | RS-3 | 28 WEST GARFIELD PARK | Unverified - | - |
| 16-10-401-035-0000 17-18-320-034-0000 | 4218 W CARROLL AVE 2130 W OGDEN AVE | Owned by City - Owned by City Y | RS-3 PD 30 | 28 WEST GARFIELD PARK 28 NEAR WEST SIDE | Unverified - Partially Verified - | - |
| 17-18-320-034-0000 | 2171 W BOWLER ST | Owned by City Y Owned by City Y | PD 30 | 28 NEAR WEST SIDE | Partially Verified - | |
| 16-11-411-016-0000 | 3325 W WALNUT ST | Owned by City - | RT-4 | 28 EAST GARFIELD PARK | Partially Verified | 3/24/1982 - |
| 16-24-207-007-0000 | 1245 S FAIRFIELD AVE | Owned by City - | RT-4 | 28 NORTH LAWNDALE | Verified | 10/3/1989 - |
| 16-11-408-065-0000 | 3300 W WALNUT ST | Owned by City - | RT-4 | 28 EAST GARFIELD PARK | Verified | 2/18/1986 - |
| 16-09-313-018-0000 16-12-324-046-0000 | 155 N LATROBE AVE 3535 W WASHINGTON BLVD | Owned by City - Owned by City - | RS-3 POS-1 | 28 AUSTIN 28 EAST GARFIELD PARK | Unverified - Verified | 7/29/1998 - |
| 16-12-324-046-0000 | 4607 W SUPERIOR ST | Owned by City - Owned by City - | M1-1 | 28 AUSTIN | Unverified - | 7/29/1998 - |
| 16-10-104-038-0000 | 4702 W ERIE ST | Owned by City - | RS-3 | 28 AUSTIN | Unverified - | - |
| 16-10-105-024-0000 | 4650 W ERIE ST | Owned by City - | M1-1 | 28 AUSTIN | Unverified - | - |
| 16-10-106-035-0000 | 601 N CICERO AVE | Owned by City - | B3-1 | 28 AUSTIN | Unverified - | - |
| 16-10-318-002-0000 | 167 N CICERO AVE | Owned by City - Owned by City - | B3-2 | 28 AUSTIN | Unverified - | - |
| 16-13-112-015-0000 16-15-203-029-0000 | 3150 W JACKSON BLVD 4024 W MONROE ST | Owned by City - | RM-5 RT-4 | 28 EAST GARFIELD PARK 28 WEST GARFIELD PARK | Unverified - Verified | 7/30/1979 - |
| 16-10-330-008-0000 | 4531 W WASHINGTON BLVD | Owned by City - | RT-4 | 28 WEST GARFIELD PARK | Verified | 3/19/1991 - |
| 16-13-323-011-0000 | 2834 W FILLMORE ST | Owned by City - | RT-4 | 28 NORTH LAWNDALE | Verified | 3/1/1973 - |
| 16-13-302-009-0000 | 2931 W HARRISON ST | Owned by City - | C1-2 | 28 EAST GARFIELD PARK | Unverified - | - |
| 16-13-217-036-0000 | 2610 W GLADYS AVE | Owned by City - | M1-3 | 28 EAST GARFIELD PARK | Unverified - | - |
| 16-13-323-024-0000 16-13-330-026-0000 | 1014 S CALIFORNIA AVE 2840 W ROOSEVELT RD | Owned by City - Owned by City - | C1-2 C1-3 | 28 NORTH LAWNDALE 28 NORTH LAWNDALE | Unverified - Verified | 7/31/1979 - |
| 16-13-328-022-0000 | 1122 S RICHMOND ST | Owned by City - | RT-4 | 28 NORTH LAWNDALE | Unverified - | 7/31/1979 - |
| 16-13-102-012-0000 | 21 S WHIPPLE ST | Owned by City - | RT-4 | 28 EAST GARFIELD PARK | Unverified - | - |
| 16-13-102-013-0000 | 23 S WHIPPLE ST | Owned by City - | RT-4 | 28 EAST GARFIELD PARK | Unverified - | - |
| 16-13-329-006-0000 | 1115 S RICHMOND ST | Owned by City - | RT-4 | 28 NORTH LAWNDALE | Unverified - | - |
| 16-15-220-025-0000 | 4350 W VAN BUREN ST | Owned by City - | RT-4 | 28 WEST GARFIELD PARK | Unverified - | Ē |
| 16-15-220-033-0000 16-15-132-020-0000 | 4332 W VAN BUREN ST 4452 W HARRISON ST | Owned by City - Owned by City - | RT-4 M1-2 | 28 WEST GARFIELD PARK 28 WEST GARFIELD PARK | Unverified - Unverified - | - |
| 16-15-132-048-0000 | 4442 W HARRISON ST | Owned by City - | C1-2 | 28 WEST GARFIELD PARK | Unverified - | - |
| 16-15-200-015-0000 | 4301 W MADISON ST | Owned by City - | B3-2 | 28 WEST GARFIELD PARK | Unverified - | = |
| 16-15-220-036-0000 | 4320 W VAN BUREN ST | Owned by City - | RT-4 | 28 WEST GARFIELD PARK | Unverified - | - |
| 16-15-222-024-0000 | 4154 W VAN BUREN ST | Owned by City - | RT-4 | 28 WEST GARFIELD PARK | Unverified - | - |
| 16-13-309-003-0000 16-15-203-021-0000 | 3055 W LEXINGTON ST 4046 W MONROE ST | Owned by City - Owned by City - | RT-4 RT-4 | 28 EAST GARFIELD PARK 28 WEST GARFIELD PARK | Unverified - Unverified - | - |
| 16-13-120-027-0000 | 3012 W VAN BUREN ST | Owned by City - | C1-3 | 28 EAST GARFIELD PARK | Unverified - | - |
| 16-10-103-035-0000 | 4624 W HURON ST | Owned by City - | M1-1 | 28 AUSTIN | Unverified - | - |
| 16-13-404-017-0000 | 2715 W FLOURNOY ST | Owned by City - | RT-4 | 28 EAST GARFIELD PARK | Unverified - | - |
| 16-14-401-060-0000 | 4401 W HARRISON ST | Owned by City - | RT-4 | 28 WEST GARFIELD PARK | Unverified - | - |
| 16-13-303-022-0000 16-15-218-024-0000 | 2858 W FLOURNOY ST 4150 W GLADYS AVE | Owned by City - Owned by City - | RT-4 RT-4 | 28 EAST GARFIELD PARK 28 WEST GARFIELD PARK | Unverified - Unverified - | - |
| 17-19-213-020-0000 | 1809 W HASTINGS ST | Owned by City - | PD 30 | 28 NEAR WEST SIDE | Verified | 5/2/1973 - |
| 16-14-105-028-0000 | 148 S HAMLIN BLVD | Owned by City - | RM-5 | 28 WEST GARFIELD PARK | Verified | 4/15/1976 - |
| 16-14-208-008-0000 | 3527 W ADAMS ST | Owned by City - | RT-4 | 28 EAST GARFIELD PARK | Verified | 11/9/1989 - |
| 16-13-331-030-0000 | 1140 S CALIFORNIA AVE | Owned by City - | C1-2 | 28 NORTH LAWNDALE | Verified | 10/7/1988 - |
| 16-11-411-069-0000 16-10-411-027-0000 | 3318 W LAKE ST 4026 W MAYPOLE AVE | Owned by City - Owned by City - | M1-3 RT-4 | 28 EAST GARFIELD PARK 28 WEST GARFIELD PARK | Verified Partially Verified | 7/21/1999 - 3/20/1973 - |
| 16-11-410-033-0000 | 3434 W LAKE ST | Owned by City - | M1-3 | 28 EAST GARFIELD PARK | Unverified - | 3/20/19/3 - |
| 16-11-411-011-0000 | 3335 W WALNUT ST | Owned by City - | RT-4 | 28 EAST GARFIELD PARK | Unverified - | - |
| 16-11-407-025-0000 | 3401 W FULTON BLVD | Owned by City - | RT-4 | 28 EAST GARFIELD PARK | Partially Verified | 5/9/1978 - |
| 16-10-405-039-0000 | 4210 W LAKE ST | Owned by City - | PMD 9 | 28 WEST GARFIELD PARK | Unverified - | - |
| 16-10-405-034-0000 | 4232 W LAKE ST 3238 W MAYPOLE AVE | Owned by City - Owned by City - | PMD 9 RM-5 | 28 WEST GARFIELD PARK | Unverified - Partially Verified | 2/7/1969 - |
| 16-11-412-052-0000 16-11-411-076-0000 | 3210 W LAKE ST | Owned by City - | C1-3 | 28 EAST GARFIELD PARK 28 EAST GARFIELD PARK | Unverified - | 2/1/1909 - |
| 16-13-107-038-0000 | 3132 W FIFTH AVE | Owned by City - | C1-3 | 28 EAST GARFIELD PARK | Verified | 6/12/2001 - |
| 16-13-107-047-0000 | 3110 W FIFTH AVE | Owned by City - | C1-3 | 28 EAST GARFIELD PARK | Unverified - | - |
| 16-15-115-030-0000 | 4440 W JACKSON BLVD | Owned by City - | RT-4 | 28 WEST GARFIELD PARK | Unverified - | - |
| 16-15-100-018-0000 16-16-207-023-0000 | 4756 W MONROE ST 5030 W QUINCY ST | Owned by City - | B3-2 RT-4 | 28 AUSTIN 28 AUSTIN | Unverified - Unverified - | - |
| 16-11-415-021-0000 | 3251 W WARREN BLVD | Owned by City - Owned by City - | RM-5 | 28 EAST GARFIELD PARK | Verified | 6/23/1999 - |
| 16-11-310-044-0000 | 3812 W WASHINGTON BLVD | Owned by City - | RM-5 | 28 WEST GARFIELD PARK | Unverified - | - |
| 16-11-310-020-0000 | 128 N HAMLIN BLVD | Owned by City - | RM-6 | 28 WEST GARFIELD PARK | Partially Verified | 6/18/1980 - |
| 16-10-420-044-0000 | 4111 W WEST END AVE | Owned by City - | RT-4 | 28 WEST GARFIELD PARK | Partially Verified | 1/29/1975 - |
| 16-11-308-025-0000 16-11-412-050-0000 | 3850 W WEST END AVE 3242 W MAYPOLE AVE | Owned by City - Owned by City - | RM-5 RM-5 | 28 WEST GARFIELD PARK 28 EAST GARFIELD PARK | Partially Verified Partially Verified | 6/18/1980 - 7/9/2018 - |
| 16-24-207-032-0000 | 2720 W 14TH ST | Owned by City - | PD 49 | 28 NORTH LAWNDALE | Unverified - | |
| 16-10-406-017-0000 | 4119 W CARROLL AVE | Owned by City - | RS-3 | 28 WEST GARFIELD PARK | Unverified - | = |
| 16-10-405-002-0000 | 4257 W CARROLL AVE | Owned by City - | RS-3 | 28 WEST GARFIELD PARK | Unverified - | - |
| 16-10-405-024-0000 | 4201 W CARROLL AVE | Owned by City - | RS-3 | 28 WEST GARFIELD PARK | Unverified - | - |
| 16-10-402-023-0000 16-10-403-020-0000 | 4136 W CARROLL AVE 4048 W CARROLL AVE | Owned by City - Owned by City - | RS-3 RS-3 | 28 WEST GARFIELD PARK 28 WEST GARFIELD PARK | Unverified - Unverified - | |
| 16-11-402-007-0000 | 3348 W CARROLL AVE | Owned by City - | M1-2 | 28 EAST GARFIELD PARK | Partially Verified | 11/9/1989 - |
| 17-19-213-007-0000 | 1841 W HASTINGS ST | Owned by City - | PD 30 | 28 NEAR WEST SIDE | Verified | 8/6/1969 - |
| 16-10-422-011-0000 | 4350 W MADISON ST | Owned by City - | B3-2 | 28 WEST GARFIELD PARK | Unverified - | Ē |
| 16-24-207-035-0000 | 1353 S FAIRFIELD AVE | Owned by City - | PD 49 PD 30 | 28 NORTH LAWNDALE | Unverified - Partially Verified - | - |
| 17-18-320-044-0000 16-10-331-012-0000 | 2144 W OGDEN AVE 4423 W WASHINGTON BLVD | Owned by City Y Owned by City - | PD 30 RT-4 | 28 NEAR WEST SIDE 28 WEST GARFIELD PARK | Partially Verified - Verified | 11/17/1999 - |
| 16-24-201-004-0000 | 2713 W ROOSEVELT RD | Owned by City - | C2-2 | 28 NORTH LAWNDALE | Verified | 5/3/1988 - |
| 17-17-325-007-0000 | 1439 W TAYLOR ST | Owned by City - | B3-2 | 28 NEAR WEST SIDE | Verified | 2/14/1987 - |
| 16-09-424-001-0000 | 4857 W WEST END AVE | Owned by City - | RT-4 | 28 AUSTIN | Unverified - | - |
| 16-09-424-005-0000 | 4941 W WEST END AVE | Owned by City - | RT-4 | 28 AUSTIN | Unverified - | |
| 16-13-107-039-0000 16-11-305-024-0000 | 3130 W FIFTH AVE 3938 W MAYPOLE AVE | Owned by City - Owned by City - | C1-3 M1-2 | 28 EAST GARFIELD PARK 28 WEST GARFIELD PARK | Verified Partially Verified - | 6/11/2006 - |
| 16-13-112-011-0000 | 217 S KEDZIE AVE | Owned by City - | RM-5 | 28 EAST GARFIELD PARK | Unverified - | - - |
| 16-09-405-020-0000 | 4819 W LAKE ST | Owned by City - | C1-2 | 28 AUSTIN | Unverified - | ē |
| 16-15-217-038-0000 | 4218 W GLADYS AVE | Owned by City - | RT-4 | 28 WEST GARFIELD PARK | Verified | 3/26/1991 - |
| 16-11-411-051-0000 16-09-324-013-0000 | 3209 W WALNUT ST 33 N LATROBE AVE | Owned by City - Owned by City - | B3-2 RT-4 | 28 EAST GARFIELD PARK 28 AUSTIN | Verified Unverified - | 3/24/1982 - |
| 79-03-354-013-0000 | 33 IN EATTHODE AVE | Switca by City - | 11.174 | 25 AOSTIN | Silvernieu - | - |

| 16-13-235-007-0000 16-13-102-031-0000 16-13-217-026-0000 | | | | | | |
|----------------------------------------------------------------------------------------------------------------------------------------------------------------------------------------------------------------------------------------------------------------------------------------------------------------------------------------------------------------------------------------------------------------------------------------------------------------------------------------------------------------------------------------------------------------------------------------------------------------------------------------------------------------------------------------------------------------------------------------------------------------------------------------------------------------------------------------------------------------------------------------------------------------------------------------------------------------------------------------------------------------------------------------------------------------------------------------------------------------------------------------------------------------------------------------------------------------------------------------------------------------------------------------------------------------------------|--------------------------------------------------------------------------------------------------------------------------------------------------------------------------------------------------------------------------------------------------------------------------------------------------------------------------------------------------------------------------------------------------------------------------------------------------------------------------------------------------------------------------------------------------------------------------------------------------------------------------------------------------------------------------------------------------------------------------------------------------------------------------------------------------------------------------------------------------------------------------------------------------------------------------------------------------------------------------------------------------------------------------------------------------------------------------------------------------------------------------------------------------------------------------------------------------------------------------------------------------------------------------------------------------------------------------------------------------------------------------------------------------------------------------------------------------------------------------------------------------------------------------------------------------------------------------------------------------------------------------------------------------------------------------------------------------------------------------------------------------------------------------------------------------------------------------------------------------------------------------------------------------------------------------------------------------------------------------------------------------------------------------------------------------------------------------------------------------------------------------------|---------------------------------------------------------------------------------------------------------------------------------------------------------------------------------------------------------------------------------------------------------------------------------------------------------------------------------------------------------------------------------------------------------------------------------------------------------------------------------------------------------------------------------------------------------------------------------------------------------------------------------------------------------------------------------------------------------------------------------------------------------------------------------------------------------------------------------------------------------------------------------------------------------------------------------------------------------------------------------------------------------------------------------------------------------------------------------------------------------------------------------------------------------------------------------------------------------------------------------------------------------------------------------------------------------------------------------|------------------------------------------------------------------------------------------------------------------------------------------------------------------|--------------------------------------------------------------------------------------------------------------------------------------------------------------------------------------------------------------------------------------------------------------------------------------------------------------------------------------------------------------------------------------------------------------------------------------------------------------------------------------------------------------------------------------------------------------------------------------------------------------------------------------------------------------------------------------------------------------------------------------------------------------------------------------------------------------------------------------------------------------------------------------------------------------------------------------------------------------------------------------------------------------------------------------------------------------------------------------------------------------------------------------------------------------------------------------------------------------------------------------------------------------------------------------------------------------------------------------------------------------------------------------------------------------------------------------------------------------------------------------------------------------------------------------------------------------------------------------------------------------------------------------------------------------------------------------------------------------------------------------------------------------------------------------------------------------------------------------------------------------------------------------------------------------------------------------------------------------------------------------------------------------------------------------------------------------------------------------------------------------------------------|------------------------------------------------------------------------------------------------------------------------------------------------------------------------------------------------------------------------------------------------------------------------------------------------------------------------------------------------------------------------------------------------------------------------------------------------------------------------------------------------------------------------------------------------------------------------------------------------------------------------------------------------------------------------------------------------------------------------------------------------------------------------------------------------------------------------------------------------------------------------------|--------------|
| 16-13-217-026-0000 | 515 S CALIFORNIA AVE | Owned by City - | B3-3 | 28 EAST GARFIELD PARK | Unverified | = = |
| | 28 S SACRAMENTO BLVD | Owned by City - | RT-4 | 28 EAST GARFIELD PARK | Unverified | - |
| 46 43 336 030 0000 | 2644 W GLADYS AVE | Owned by City - | M1-3 | 28 EAST GARFIELD PARK | Unverified | - |
| 16-13-326-039-0000 | 3046 W ROOSEVELT RD | Owned by City - | C1-3 | 28 NORTH LAWNDALE | Unverified | - |
| 16-13-327-002-0000 | 1105 S WHIPPLE ST | Owned by City - | RT-4 | 28 NORTH LAWNDALE | Unverified | _ |
| 16-13-107-018-0000 | 3129 W MONROE ST | Owned by City - | RM-5 | 28 EAST GARFIELD PARK | Unverified | |
| 16-13-107-052-0000 | 3074 W FIFTH AVE | Owned by City - | C1-3 | 28 EAST GARFIELD PARK | Unverified | |
| 16-13-107-052-0000 | | | | | | |
| | 3074 W FIFTH AVE | Owned by City | C1-3 | 28 EAST GARFIELD PARK | Unverified | - |
| 16-13-101-004-0000 | 3033 W MADISON ST | Owned by City - | B3-3 | 28 EAST GARFIELD PARK | Unverified | - |
| 16-15-132-050-0000 | 4430 W HARRISON ST | Owned by City - | C1-2 | 28 WEST GARFIELD PARK | Unverified | - |
| 16-15-223-027-0000 | 4046 W VAN BUREN ST | Owned by City - | RT-4 | 28 WEST GARFIELD PARK | Unverified | - |
| 16-13-404-013-0000 | 2725 W FLOURNOY ST | Owned by City - | RT-4 | 28 EAST GARFIELD PARK | Unverified | - |
| 16-14-106-011-0000 | 3901 W ADAMS ST | Owned by City - | RM-5 | 28 WEST GARFIELD PARK | Unverified | - |
| 16-15-210-037-0000 | 4118 W ADAMS ST | Owned by City - | RT-4 | 28 WEST GARFIELD PARK | Unverified | _ |
| 16-15-214-024-0000 | 4156 W JACKSON BLVD | Owned by City - | RT-4 | 28 WEST GARFIELD PARK | Unverified | |
| | 4328 W GLADYS AVE | | | | | |
| 16-15-216-033-0000 | | Owned by City - | RT-4 | 28 WEST GARFIELD PARK | Unverified | - |
| 16-13-303-026-0000 | 2848 W FLOURNOY ST | Owned by City - | RT-4 | 28 EAST GARFIELD PARK | Unverified | - |
| 16-15-120-034-0000 | 4424 W GLADYS AVE | Owned by City - | RT-4 | 28 WEST GARFIELD PARK | Unverified | - |
| 16-15-123-019-0000 | 4534 W VAN BUREN ST | Owned by City - | RT-4 | 28 WEST GARFIELD PARK | Unverified | - |
| 16-15-124-044-0000 | 352 S KOSTNER AVE | Owned by City - | RT-4 | 28 WEST GARFIELD PARK | Unverified | _ |
| 16-13-114-005-0000 | 3057 W FIFTH AVE | Owned by City - | C1-2 | 28 EAST GARFIELD PARK | Unverified | |
| 17-19-213-008-0000 | 1837 W HASTINGS ST | Owned by City - | PD 30 | 28 NEAR WEST SIDE | Verified | 2/7/1969 - |
| | | | | | | |
| 16-10-410-023-0000 | 357 N KARLOV AVE | Owned by City - | RS-3 | 28 WEST GARFIELD PARK | Partially Verified | 5/9/1978 - |
| 16-10-409-028-0000 | 4212 W MAYPOLE AVE | Owned by City - | RT-4 | 28 WEST GARFIELD PARK | Partially Verified | 9/25/1972 - |
| 16-11-410-036-0000 | 3416 W LAKE ST | Owned by City - | M1-3 | 28 EAST GARFIELD PARK | Unverified | - |
| 16-11-410-031-0000 | 3438 W LAKE ST | Owned by City - | M1-3 | 28 EAST GARFIELD PARK | Unverified | - |
| 16-10-411-002-0000 | 4049 W LAKE ST | Owned by City - | PMD 9 | 28 WEST GARFIELD PARK | Unverified | - |
| 16-11-410-016-0000 | 3423 W WALNUT ST | Owned by City - | RT-4 | 28 EAST GARFIELD PARK | Unverified | _ |
| 16-10-406-032-0000 | 4136 W LAKE ST | Owned by City - | PMD 9 | 28 WEST GARFIELD PARK | Verified | 4/2/1984 - |
| 16-10-405-040-0000 | 4208 W LAKE ST | | PMD 9 | 28 WEST GARFIELD PARK | Unverified | 4/2/1304 |
| | | | | | | - |
| 16-11-402-034-0000 | 3236 W CARROLL AVE | Owned by City - | M1-2 | 28 EAST GARFIELD PARK | Unverified | - |
| 16-11-310-008-0000 | 3845 W WEST END AVE | Owned by City - | RM-5 | 28 WEST GARFIELD PARK | Partially Verified | 10/3/1985 - |
| 16-11-412-034-0000 | 3332 W MAYPOLE AVE | Owned by City - | RM-5 | 28 EAST GARFIELD PARK | Unverified | |
| 16-11-408-066-0000 | 3264 W WALNUT ST | Owned by City - | RT-4 | 28 EAST GARFIELD PARK | Unverified | |
| 16-10-405-042-0000 | 4204 W LAKE ST | Owned by City - | PMD 9 | 28 WEST GARFIELD PARK | Unverified | _ |
| | 3346 W CARROLL AVE | | | 28 EAST GARFIELD PARK | | - |
| 16-11-402-008-0000 | | Owned by City - | M1-2 | | Unverified | |
| 16-13-329-033-0000 | 2918 W ROOSEVELT RD | Owned by City - | C1-3 | 28 NORTH LAWNDALE | Verified | 11/30/1999 - |
| 16-13-329-037-0000 | 2908 W ROOSEVELT RD | Owned by City - | C1-3 | 28 NORTH LAWNDALE | Verified | 10/25/1999 - |
| 16-11-305-021-0000 | 3944 W MAYPOLE AVE | Owned by City - | M1-2 | 28 WEST GARFIELD PARK | Unverified | - |
| 16-24-209-046-0000 | 2606 W OGDEN AVE | Owned by City - | PD 1430 | 28 NORTH LAWNDALE | Partially Verified | _ |
| 16-15-113-004-0000 | 4647 W JACKSON BLVD | Owned by City - | RS-3 | 28 AUSTIN | Unverified | |
| | | | | 28 WEST GARFIELD PARK | | |
| 16-15-115-008-0000 | 4441 W ADAMS ST | Owned by City - | RT-4 | | Unverified | - |
| 16-15-101-020-0000 | 4634 W MONROE ST | Owned by City - | RS-3 | 28 AUSTIN | Unverified | - |
| 16-16-202-048-0000 | 16 S CICERO AVE | Owned by City - | B3-2 | 28 AUSTIN | Unverified | - |
| 16-15-106-016-0000 | 4507 W MONROE ST | Owned by City - | RT-4 | 28 WEST GARFIELD PARK | Unverified | |
| 16-15-500-016-0000 | 614 S KILBOURN AVE | Owned by City - | M1-2 | 28 WEST GARFIELD PARK | Unverified | _ |
| 16-15-103-003-0000 | 4453 W MADISON ST | Owned by City - | B3-2 | 28 WEST GARFIELD PARK | Verified | 12/6/1979 - |
| | 4008 W MADISON ST | | B1-3 | 28 WEST GARFIELD PARK | Unverified | 12/0/13/3 |
| 16-10-425-029-0000 | | Owned by City - | | | | |
| 16-11-415-016-0000 | 3301 W WARREN BLVD | Owned by City - | RM-5 | 28 EAST GARFIELD PARK | Verified | 8/20/1981 - |
| 16-11-310-007-0000 | 3849 W WEST END AVE | Owned by City - | RM-5 | 28 WEST GARFIELD PARK | Partially Verified | 10/3/1985 - |
| 16-11-308-023-0000 | 3854 W WEST END AVE | Owned by City - | RM-5 | 28 WEST GARFIELD PARK | Verified | 11/5/1999 - |
| 16-10-414-021-0000 | 4205 W MAYPOLE AVE | Owned by City - | RT-4 | 28 WEST GARFIELD PARK | Unverified | - |
| 16-10-416-023-0000 | 212 N KEYSTONE AVE | Owned by City - | RT-4 | 28 WEST GARFIELD PARK | Verified | 3/13/2018 - |
| 16-10-406-001-0000 | 4159 W CARROLL AVE | Owned by City - | RS-3 | 28 WEST GARFIELD PARK | Unverified | -,, |
| | | | | | | |
| 16-10-407-004-0000 | 4051 W CARROLL AVE | Owned by City - | RS-3 | 28 WEST GARFIELD PARK | Unverified | - |
| 16-10-405-003-0000 | 4255 W CARROLL AVE | Owned by City - | RS-3 | 28 WEST GARFIELD PARK | Unverified | - |
| 16-10-405-015-0000 | 4225 W CARROLL AVE | Owned by City - | RS-3 | 28 WEST GARFIELD PARK | t to a constitue of | |
| 46 40 403 030 0000 | | Owned by City - | | 20 WEST GARTIELD FARK | Unverified | - |
| 16-10-402-030-0000 | 4118 W CARROLL AVE | | RS-3 | 28 WEST GARFIELD PARK | Unverified | |
| 17-18-320-067-0000 | 4118 W CARROLL AVE 2128 W OGDEN AVE | Owned by City - | | 28 WEST GARFIELD PARK | Unverified | |
| 17-18-320-067-0000 | 2128 W OGDEN AVE | Owned by City - Owned by City Y | PD 30 | 28 WEST GARFIELD PARK 28 NEAR WEST SIDE | Unverified Partially Verified | |
| 17-18-320-067-0000 17-18-320-030-0000 | 2128 W OGDEN AVE 2126 W OGDEN AVE | Owned by City - Owned by City Y Owned by City Y | PD 30 PD 30 | 28 WEST GARFIELD PARK 28 NEAR WEST SIDE 28 NEAR WEST SIDE | Unverified Partially Verified Partially Verified | |
| 17-18-320-067-0000 17-18-320-030-0000 17-18-320-039-0000 | 2128 W OGDEN AVE 2126 W OGDEN AVE 2134 W OGDEN AVE | Owned by City - Owned by City Y Owned by City Y Owned by City Y | PD 30 PD 30 PD 30 | 28 WEST GARFIELD PARK 28 NEAR WEST SIDE 28 NEAR WEST SIDE 28 NEAR WEST SIDE | Unverified Partially Verified Partially Verified Partially Verified | |
| 17-18-320-067-0000 17-18-320-030-0000 17-18-320-039-0000 16-10-403-017-0000 | 2128 W OGDEN AVE 2126 W OGDEN AVE 2134 W OGDEN AVE 4054 W CARROLL AVE | Owned by City - Owned by City Y Owned by City Y Owned by City Y Owned by City - | PD 30 PD 30 PD 30 RS-3 | 28 WEST GARFIELD PARK 28 NEAR WEST SIDE 28 NEAR WEST SIDE 28 NEAR WEST SIDE 28 WEST GARFIELD PARK | Unverified Partially Verified Partially Verified Partially Verified Verified | |
| 17-18-320-067-0000 17-18-320-030-0000 17-18-320-039-0000 | 2128 W OGDEN AVE 2126 W OGDEN AVE 2134 W OGDEN AVE 4054 W CARROLL AVE 44 N LATROBE AVE | Owned by City - Owned by City Y Owned by City Y Owned by City Y Owned by City - Owned by City - | PD 30 PD 30 PD 30 RS-3 RS-3 | 28 WEST GARFIELD PARK 28 NEAR WEST SIDE 28 NEAR WEST SIDE 28 NEAR WEST SIDE | Unverified Partially Verified Partially Verified Partially Verified Verified Verified | |
| 17-18-320-067-0000 17-18-320-030-0000 17-18-320-039-0000 16-10-403-017-0000 | 2128 W OGDEN AVE 2126 W OGDEN AVE 2134 W OGDEN AVE 4054 W CARROLL AVE | Owned by City - Owned by City Y Owned by City Y Owned by City Y Owned by City - | PD 30 PD 30 PD 30 RS-3 | 28 WEST GARFIELD PARK 28 NEAR WEST SIDE 28 NEAR WEST SIDE 28 NEAR WEST SIDE 28 WEST GARFIELD PARK | Unverified Partially Verified Partially Verified Partially Verified Verified | |
| 17-18-320-067-0000 17-18-320-030-0000 17-18-320-039-0000 16-10-403-017-0000 16-09-323-022-0000 | 2128 W OGDEN AVE 2126 W OGDEN AVE 2134 W OGDEN AVE 4054 W CARROLL AVE 44 N LATROBE AVE | Owned by City - Owned by City Y Owned by City Y Owned by City Y Owned by City - Owned by City - | PD 30 PD 30 PD 30 RS-3 RS-3 | 28 WEST GARFIELD PARK 28 NEAR WEST SIDE 28 NEAR WEST SIDE 28 NEAR WEST SIDE 28 WEST GARFIELD PARK 28 AUSTIN | Unverified Partially Verified Partially Verified Partially Verified Verified Verified | |
| 17-18-320-067-0000 17-18-320-030-0000 17-18-320-039-0000 16-10-403-017-0000 16-09-323-022-0000 16-09-313-004-0000 16-09-416-023-0000 | 2128 W OGDEN AVE 2126 W OGDEN AVE 2134 W OGDEN AVE 4054 W CARROLL AVE 44 N LATROBE AVE 223 N LATROBE AVE 152 N LAPORTE AVE | Owned by City - Owned by City Y Owned by City Y Owned by City Y Owned by City - | PD 30 PD 30 PD 30 RS-3 RS-3 RS-3 RT-4 | 28 WEST GARFIELD PARK 28 NEAR WEST SIDE 28 NEAR WEST SIDE 28 NEAR WEST SIDE 28 WEST GARFIELD PARK 28 AUSTIN 28 AUSTIN 28 AUSTIN | Unverified Partially Verified Partially Verified Partially Verified Verified Verified Unverified Unverified | |
| 17-18-320-067-0000 17-18-320-030-0000 17-18-320-039-0000 16-10-403-017-0000 16-09-323-022-0000 16-09-313-004-0000 16-09-416-023-0000 16-10-100-036-0000 | 2128 W OGDEN AVE 2126 W OGDEN AVE 2134 W OGDEN AVE 4054 W CARROLL AVE 44 N LATROBE AVE 223 N LATROBE AVE 152 N LAPORTE AVE 4700 W SUPERIOR ST | Owned by City - Owned by City Y Owned by City Y Owned by City - | PD 30 PD 30 PD 30 RS-3 RS-3 RS-3 RT-4 RS-3 | 28 WEST GARFIELD PARK 28 NEAR WEST SIDE 28 NEAR WEST SIDE 28 NEAR WEST SIDE 28 WEST GARFIELD PARK 28 AUSTIN 28 AUSTIN 28 AUSTIN 28 AUSTIN 28 AUSTIN | Unverified Partially Verified Partially Verified Partially Verified Verified Verified Unverified Unverified Unverified | |
| 17-18-320-067-0000 17-18-320-030-0000 15-18-320-039-0000 16-10-403-017-0000 16-09-323-022-0000 16-09-313-004-0000 16-10-100-036-0000 16-10-105-001-0000 | 2128 W OGDEN AVE 2126 W OGDEN AVE 2134 W OGDEN AVE 4054 W CARROLL AVE 44 N LATROBE AVE 223 N LATROBE AVE 152 N LAPORTE AVE 4700 W SUPERIOR ST 4655 W HURON ST | Owned by City - Owned by City Y Owned by City Y Owned by City Y Owned by City - | PD 30 PD 30 PD 30 RS-3 RS-3 RS-3 RT-4 RS-3 M1-1 | 28 WEST GARFIELD PARK 28 NEAR WEST SIDE 28 NEAR WEST SIDE 28 NEAR WEST SIDE 28 WEST GARRIELD PARK 28 AUSTIN | Unverified Partially Verified Partially Verified Partially Verified Verified Verified Unverified Unverified Unverified Unverified Unverified Unverified | |
| 17-18-320-067-0000 17-18-320-030-0000 17-18-320-039-0000 16-10-403-017-0000 16-09-323-022-0000 16-09-313-004-0000 16-09-416-023-0000 16-10-100-036-0000 16-10-100-0010000 16-10-106-009-0000 | 2128 W OGDEN AVE 2126 W OGDEN AVE 2134 W OGDEN AVE 4054 W CARROLL AVE 44 N LATROBE AVE 223 N LATROBE AVE 152 N LAPORTE AVE 4700 W SUPERIOR ST 4655 W HURON ST 4735 W ERIE ST | Owned by City - Owned by City Y Owned by City Y Owned by City Y Owned by City - | PD 30 PD 30 PD 30 RS-3 RS-3 RS-3 RT-4 RS-3 M1-1 RS-3 | 28 WEST GARFIELD PARK 28 NEAR WEST SIDE 28 NEAR WEST SIDE 28 NEAR WEST SIDE 28 WEST GARFIELD PARK 28 AUSTIN | Unverified Partially Verified Partially Verified Partially Verified Verified Verified Unverified Unverified Unverified Unverified Unverified Unverified Unverified | |
| 17-18-320-067-0000 17-18-320-030-0000 17-18-320-039-0000 16-10-403-017-0000 16-09-323-022-0000 16-09-313-004-0000 16-10-100-036-0000 16-10-105-001-00000 16-10-106-009-0000 16-10-106-009-0000 | 2128 W OGDEN AVE 2126 W OGDEN AVE 2134 W OGDEN AVE 4054 W CARROLL AVE 44 N LATROBE AVE 223 N LATROBE AVE 152 N LAPORTE AVE 4700 W SUPERIOR ST 4655 W HURON ST 4735 W ERIE ST 4733 W ERIE ST | Owned by City - Owned by City Y Owned by City Y Owned by City Y Owned by City - | PD 30 PD 30 PD 30 RS-3 RS-3 RS-3 RT-4 RS-3 M1-1 RS-3 RS-3 | 28 WEST GARFIELD PARK 28 NEAR WEST SIDE 28 NEAR WEST SIDE 28 NEAR WEST SIDE 28 WEST GARFIELD PARK 28 AUSTIN | Unverified Partially Verified Partially Verified Partially Verified Verified Verified Unverified Unverified Unverified Unverified Unverified Unverified Unverified Unverified | |
| 17-18-320-067-0000 17-18-320-030-0000 17-18-320-039-0000 16-10-403-017-0000 16-09-323-022-0000 16-09-313-004-0000 16-09-416-023-0000 16-10-100-036-0000 16-10-106-009-0000 16-10-106-010-0000 16-10-18-001-00000 16-10-18-001-00000 | 2128 W OGDEN AVE 2126 W OGDEN AVE 2134 W OGDEN AVE 4054 W CARROLL AVE 44 N LATROBE AVE 223 N LATROBE AVE 152 N LAPORTE AVE 4700 W SUPERIOR ST 4735 W ERIE ST 4733 W ERIE ST 173 N CICERO AVE | Owned by City V Owned by City Y Owned by City Y Owned by City Y Owned by City - | PD 30 PD 30 PD 30 RS-3 RS-3 RT-4 RS-3 M1-1 RS-3 RS-3 B3-2 | 28 WEST GARFIELD PARK 28 NEAR WEST SIDE 28 NEAR WEST SIDE 28 NEAR WEST SIDE 28 WEST GARRIELD PARK 28 AUSTIN | Unverified Partially Verified Partially Verified Partially Verified Verified Verified Unverified Unverified Unverified Unverified Unverified Unverified Unverified Unverified Unverified | 4/11/2003 |
| 17-18-320-067-0000 17-18-320-030-0000 17-18-320-039-0000 16-10-403-017-0000 16-09-323-022-0000 16-09-313-004-0000 16-10-100-036-0000 16-10-100-036-0000 16-10-106-010-0000 16-10-106-010-0000 16-10-106-010-0000 16-10-108-010-0000 16-10-38-001-00000 16-13-404-027-0000 | 2128 W OGDEN AVE 2126 W OGDEN AVE 2134 W OGDEN AVE 4054 W CARROLL AVE 44 N LATROBE AVE 223 N LATROBE AVE 152 N LAPORTE AVE 4700 W SUPERIOR ST 4655 W HURON ST 4735 W ERIE ST 179 N CICERO AVE 2738 W LEXINGTON ST | Owned by City Y Owned by City Y Owned by City Y Owned by City Y Owned by City - | PD 30 PD 30 PD 30 RS-3 RS-3 RT-4 RS-3 M1-1 RS-3 RS-3 RT-4 | 28 WEST GARFIELD PARK 28 NEAR WEST SIDE 28 NEAR WEST SIDE 28 NEAR WEST SIDE 28 WEST GARFIELD PARK 28 AUSTIN | Unverified Partially Verified Partially Verified Partially Verified Verified Verified Unverified Verified Verified | 4/11/2003 |
| 17-18-320-067-0000 17-18-320-030-0000 17-18-320-039-0000 16-10-403-017-0000 16-09-323-022-0000 16-09-313-004-0000 16-09-416-023-0000 16-10-100-036-0000 16-10-106-009-0000 16-10-106-010-0000 16-10-18-001-00000 16-10-18-001-00000 | 2128 W OGDEN AVE 2126 W OGDEN AVE 2134 W OGDEN AVE 4054 W CARROLL AVE 44 N LATROBE AVE 223 N LATROBE AVE 152 N LAPORTE AVE 4700 W SUPERIOR ST 4735 W ERIE ST 4733 W ERIE ST 173 N CICERO AVE | Owned by City V Owned by City Y Owned by City Y Owned by City Y Owned by City - | PD 30 PD 30 PD 30 RS-3 RS-3 RT-4 RS-3 M1-1 RS-3 RS-3 B3-2 | 28 WEST GARFIELD PARK 28 NEAR WEST SIDE 28 NEAR WEST SIDE 28 NEAR WEST SIDE 28 WEST GARRIELD PARK 28 AUSTIN | Unverified Partially Verified Partially Verified Partially Verified Verified Verified Unverified Unverified Unverified Unverified Unverified Unverified Unverified Unverified Unverified | 4/11/2003 |
| 17-18-320-067-0000 17-18-320-030-0000 17-18-320-039-0000 16-10-403-017-0000 16-09-323-022-0000 16-09-313-004-0000 16-10-100-036-0000 16-10-100-036-0000 16-10-106-010-0000 16-10-106-010-0000 16-10-106-010-0000 16-10-108-010-0000 16-10-38-001-00000 16-13-404-027-0000 | 2128 W OGDEN AVE 2126 W OGDEN AVE 2134 W OGDEN AVE 4054 W CARROLL AVE 44 N LATROBE AVE 223 N LATROBE AVE 152 N LAPORTE AVE 4700 W SUPERIOR ST 4655 W HURON ST 4735 W ERIE ST 179 N CICERO AVE 2738 W LEXINGTON ST | Owned by City Y Owned by City Y Owned by City Y Owned by City Y Owned by City - | PD 30 PD 30 PD 30 RS-3 RS-3 RT-4 RS-3 M1-1 RS-3 RS-3 RT-4 | 28 WEST GARFIELD PARK 28 NEAR WEST SIDE 28 NEAR WEST SIDE 28 NEAR WEST SIDE 28 WEST GARFIELD PARK 28 AUSTIN | Unverified Partially Verified Partially Verified Partially Verified Verified Verified Unverified Verified Verified | 4/11/2003 |
| 17-18-320-067-0000 17-18-320-030-0000 17-18-320-039-0000 16-10-403-017-0000 16-09-323-022-0000 16-09-313-004-0000 16-09-416-023-0000 16-10-100-036-0000 16-10-106-010-0000 16-10-118-001-00000 16-13-3404-027-0000 16-13-326-006-0000 | 2128 W OGDEN AVE 2126 W OGDEN AVE 2134 W OGDEN AVE 4054 W CARROLL AVE 44 N LATROBE AVE 223 N LATROBE AVE 152 N LAPORTE AVE 4700 W SUPERIOR ST 4755 W ERIE ST 4733 W ERIE ST 179 N CICERO AVE 2738 W LEXINGTON ST 3530 W ADAMS ST 1115 S ALBANY AVE | Owned by City V Owned by City Y Owned by City Y Owned by City Y Owned by City - | PD 30 PD 30 PD 30 PD 30 RS-3 RS-3 RT-4 RS-3 M1-1 RS-3 RS-3 RS-3 RS-3 RS-4 RS-3 | 28 WEST GARFIELD PARK 28 NEAR WEST SIDE 28 NEAR WEST SIDE 28 NEAR WEST SIDE 28 WEST GARFIELD PARK 28 AUSTIN | Unverified Partially Verified Partially Verified Partially Verified Verified Verified Unverified Unverified Unverified Unverified Unverified Unverified Unverified Unverified Verified Verified Verified Verified | 4/11/2003 |
| 17-18-320-067-0000 17-18-320-030-0000 17-18-320-039-0000 16-10-403-017-0000 16-09-323-022-0000 16-09-313-004-0000 16-10-100-036-0000 16-10-100-036-0000 16-10-106-010-0000 16-10-106-010-0000 16-11-106-010-0000 16-13-404-027-0000 16-13-404-027-0000 16-13-102-00000000000000000000000000000000 | 2128 W OGDEN AVE 2126 W OGDEN AVE 2134 W OGDEN AVE 4054 W CARROLL AVE 44 N LATROBE AVE 223 N LATROBE AVE 152 N LAPORTE AVE 4700 W SUPERIOR ST 4655 W HURON ST 4735 W ERIE ST 179 N CICERO AVE 2738 W LEXINGTON ST 3530 W ADAMS ST 1115 S ALBANY AVE 20 S SACRAMENTO BLVD | Owned by City Y Owned by City Y Owned by City Y Owned by City Y Owned by City - | PD 30 PD 30 PD 30 RS-3 RS-3 RS-3 RT-4 RS-3 M1-1 RS-3 RS-3 RS-3 RS-4 RT-4 RM-5 RT-4 | 28 WEST GARFIELD PARK 28 NEAR WEST SIDE 28 NEAR WEST SIDE 28 NEAR WEST SIDE 28 WEST GARFIELD PARK 28 AUSTIN 28 EAST GARFIELD PARK | Unverified Partially Verified Partially Verified Partially Verified Verified Verified Unverified Unverified Unverified Unverified Unverified Unverified Unverified Verified Verified Verified Verified Verified Verified Unverified Unverified | 4/11/2003 |
| 17-18-320-067-0000 17-18-320-030-0000 17-18-320-039-0000 16-10-403-017-0000 16-09-323-022-0000 16-09-313-004-0000 16-10-100-036-0000 16-10-100-036-0000 16-10-106-009-0000 16-10-106-009-0000 16-10-138-001-0000 16-13-318-001-0000 16-13-318-001-0000 16-13-33-00000 16-13-318-001-0000 16-13-318-001-0000 16-13-318-001-0000 16-13-318-001-0000 16-13-318-001-0000 16-13-318-001-0000 16-13-318-001-0000 16-13-318-001-0000 16-13-102-00000 16-13-102-0000000 | 2128 W OGDEN AVE 2126 W OGDEN AVE 2134 W OGDEN AVE 4054 W CARROLL AVE 44 N LATROBE AVE 223 N LATROBE AVE 152 N LAPORTE AVE 4700 W SUPERIOR ST 4655 W HURON ST 4733 W ERIE ST 179 N CICERO AVE 2738 W LEXINGTON ST 3530 W ADAMS ST 1115 S ALBANY AVE 20 S SACRAMENTO BLVD | Owned by City - Owned by City Y Owned by City Y Owned by City Y Owned by City - | PD 30 PD 30 PD 30 RS-3 RS-3 RS-3 RT-4 RS-3 M1-1 RS-3 RS-3 RS-3 RS-3 RS-4 RT-4 RM-5 RT-4 | 28 WEST GARFIELD PARK 28 NEAR WEST SIDE 28 NEAR WEST SIDE 28 NEAR WEST SIDE 28 WEST GARFIELD PARK 28 AUSTIN 28 EAST GARFIELD PARK | Unverified Partially Verified Partially Verified Partially Verified Verified Verified Unverified Verified Verified Verified Unverified Unverified Unverified Unverified Unverified | 4/11/2003 |
| 17-18-320-067-0000 17-18-320-030-0000 17-18-320-039-0000 16-10-403-017-0000 16-09-323-022-0000 16-09-313-004-0000 16-09-416-023-0000 16-10-100-036-0000 16-10-106-010-0000 16-10-118-001-0000 16-13-318-001-0000 16-13-3102-0000 16-13-3102-0000 16-13-3102-0000 16-13-3102-0000 16-13-102-0000 16-13-102-0000 16-13-102-0000 16-13-102-0000 16-13-102-0000 17-20-116-006-0000 | 2128 W OGDEN AVE 2126 W OGDEN AVE 2134 W OGDEN AVE 4054 W CARROLL AVE 44 N LATROBE AVE 223 N LATROBE AVE 152 N LAPORTE AVE 4700 W SUPERIOR ST 4755 W HURON ST 4735 W ERIE ST 173 N CICERO AVE 2738 W LEXINGTON ST 3530 W ADAMS ST 1115 S ALBANY AVE 20 S SACRAMENTO BLVD 30 S SACRAMENTO BLVD 1413 S ASHLAND AVE | Owned by City V Owned by City Y Owned by City Y Owned by City Y Owned by City - | PD 30 PD 30 PD 30 RS-3 RS-3 RT-4 RS-3 M1-1 RS-3 RS-2 RT-4 RM-5 RT-4 RM-5 RT-4 | 28 WEST GARFIELD PARK 28 NEAR WEST SIDE 28 NEAR WEST SIDE 28 NEAR WEST SIDE 28 WEST GARRIELD PARK 28 AUSTIN 28 EAST GARFIELD PARK 28 NORTH LAWNDALE 28 EAST GARFIELD PARK 28 AUST GARFIELD PARK 28 AUST GARFIELD PARK 28 NORTH LAWNDALE 28 EAST GARFIELD PARK 28 NORTH GARFIELD PARK | Unverified Partially Verified Partially Verified Partially Verified Verified Verified Unverified Unverified Unverified Unverified Unverified Unverified Unverified Verified Verified Verified Partially Verified Unverified Unverified Unverified Unverified Unverified Unverified Unverified | 4/11/2003 |
| 17-18-320-067-0000 17-18-320-030-0000 17-18-320-039-0000 16-10-403-017-0000 16-09-323-022-0000 16-09-313-004-0000 16-10-100-036-0000 16-10-100-036-0000 16-10-106-010-0000 16-10-106-010-0000 16-13-404-027-0000 16-13-404-027-0000 16-13-102-0000 16-13-102-00000 16-13-102-00000 16-13-102-00000 16-13-102-00000000000000000000000000000000 | 2128 W OGDEN AVE 2126 W OGDEN AVE 2134 W OGDEN AVE 4054 W CARROLL AVE 44 N LATROBE AVE 223 N LATROBE AVE 152 N LAPORTE AVE 4700 W SUPERIOR ST 4655 W HURON ST 4735 W ERIE ST 4733 W ERIE ST 179 N CICERO AVE 2738 W LEXINGTON ST 3530 W ADAMS ST 1115 A LIBANY AVE 20 S SACRAMENTO BLVD 1413 S ASHLAND AVE 3048 W ROOSEVELT RD | Owned by City - Owned by City Y Owned by City Y Owned by City Y Owned by City - | PD 30 PD 30 RS-3 RS-3 RS-3 RT-4 RS-3 RS-3 RS-3 RS-3 RS-4 RM-1 RS-3 RS-4 RT-4 RM-5 RT-4 RT-4 RT-4 PD 896 | 28 WEST GARFIELD PARK 28 NEAR WEST SIDE 28 NEAR WEST SIDE 28 NEAR WEST SIDE 28 WEST GARFIELD PARK 28 AUSTIN 28 EAST GARFIELD PARK 29 EAST GARFIELD PARK 20 EAST GARFIELD PARK 21 EAST GARFIELD PARK 22 EAST GARFIELD PARK 23 EAST GARFIELD PARK 24 EAST GARFIELD PARK 25 EAST GARFIELD PARK 26 EAST GARFIELD PARK 27 EAST GARFIELD PARK 28 EAST GARFIELD PARK 29 EAST GARFIELD PARK 20 EAST GARFIELD PARK 21 EAST GARFIELD PARK 22 EAST GARFIELD PARK 23 EAST GARFIELD PARK 24 EAST GARFIELD PARK 25 EAST GARFIELD PARK 26 EAST GARFIELD PARK 27 EAST GARFIELD PARK 28 EAST GARFIELD PARK 28 EAST GARFIELD PARK 29 EAST GARFIELD PARK 29 EAST GARFIELD PARK 20 EAST GARFIELD PARK 20 EAST GARFIELD PARK 21 EAST GARFIELD PARK 22 EAST GARFIELD PARK 23 EAST GARFIELD PARK 24 EAST GARFIELD PARK 26 EAST GARFIELD PARK 27 EAST GARFIELD PARK 28 EAST GARFIELD PARK 28 EAST GARFIELD PARK 29 EAST GARFIELD PARK 20 EAST GARFIELD PARK 20 EAST GARFIELD PARK 21 EAST GARFIELD PARK 22 EAST GARFIELD PARK 23 EAST GARFIELD PARK 24 EAST GARFIELD PARK 26 EAST GARFIELD PARK 27 EAST GARFIELD PARK 28 EAST GARFIELD PARK 28 EAST GARFIELD PARK 29 EAST GARFIELD PARK 29 EAST GARFIELD PARK 20 EAST GARFIELD PARK 21 EAST GARFIELD PARK 22 EAST GARFIELD PARK 21 EAST GARFIELD PARK | Unverified Partially Verified Partially Verified Partially Verified Verified Verified Unverified Verified Verified Verified Verified Unverified Unverified Unverified Unverified Unverified Unverified Unverified Unverified | 4/11/2003 |
| 17-18-320-067-0000 17-18-320-030-0000 17-18-320-039-0000 16-10-403-017-0000 16-09-323-022-0000 16-09-313-004-0000 16-09-416-023-0000 16-10-100-036-0000 16-10-106-010-0000 16-10-118-001-0000 16-13-318-001-0000 16-13-3102-0000 16-13-3102-0000 16-13-3102-0000 16-13-3102-0000 16-13-102-0000 16-13-102-0000 16-13-102-0000 16-13-102-0000 16-13-102-0000 17-20-116-006-0000 | 2128 W OGDEN AVE 2126 W OGDEN AVE 2134 W OGDEN AVE 4054 W CARROLL AVE 44 N LATROBE AVE 223 N LATROBE AVE 152 N LAPORTE AVE 4700 W SUPERIOR ST 4755 W HURON ST 4735 W ERIE ST 173 N CICERO AVE 2738 W LEXINGTON ST 3530 W ADAMS ST 1115 S ALBANY AVE 20 S SACRAMENTO BLVD 30 S SACRAMENTO BLVD 1413 S ASHLAND AVE | Owned by City V Owned by City Y Owned by City Y Owned by City Y Owned by City - | PD 30 PD 30 PD 30 RS-3 RS-3 RS-3 RT-4 RS-3 RS-3 B3-2 RT-4 RM-5 RT-4 RT-4 PD 896 CL-3 RT-4 | 28 WEST GARFIELD PARK 28 NEAR WEST SIDE 28 NEAR WEST SIDE 28 NEAR WEST SIDE 28 WEST GARRIELD PARK 28 AUSTIN 28 EAST GARFIELD PARK 28 NEAR WEST SIDE 28 NORTH LAWNDALE 28 NORTH LAWNDALE 28 EAST GARFIELD PARK | Unverified Partially Verified Partially Verified Partially Verified Verified Verified Unverified Verified Verified Unverified Unverified Unverified Unverified Unverified Unverified Unverified Unverified Unverified | 4/11/2003 |
| 17-18-320-067-0000 17-18-320-030-0000 17-18-320-039-0000 16-10-403-017-0000 16-09-323-022-0000 16-09-313-004-0000 16-10-100-036-0000 16-10-100-036-0000 16-10-106-010-0000 16-10-106-010-0000 16-13-404-027-0000 16-13-404-027-0000 16-13-102-0000 16-13-102-00000 16-13-102-00000 16-13-102-00000 16-13-102-00000000000000000000000000000000 | 2128 W OGDEN AVE 2126 W OGDEN AVE 2134 W OGDEN AVE 4054 W CARROLL AVE 44 N LATROBE AVE 223 N LATROBE AVE 152 N LAPORTE AVE 4700 W SUPERIOR ST 4655 W HURON ST 4735 W ERIE ST 4733 W ERIE ST 179 N CICERO AVE 2738 W LEXINGTON ST 3530 W ADAMS ST 1115 A LIBANY AVE 20 S SACRAMENTO BLVD 1413 S ASHLAND AVE 3048 W ROOSEVELT RD | Owned by City - Owned by City Y Owned by City Y Owned by City Y Owned by City - | PD 30 PD 30 RS-3 RS-3 RS-3 RT-4 RS-3 RS-3 RS-3 RS-3 RS-4 RM-1 RS-3 RS-4 RT-4 RM-5 RT-4 RT-4 RT-4 PD 896 | 28 WEST GARFIELD PARK 28 NEAR WEST SIDE 28 NEAR WEST SIDE 28 NEAR WEST SIDE 28 WEST GARFIELD PARK 28 AUSTIN 28 EAST GARFIELD PARK 29 EAST GARFIELD PARK 20 EAST GARFIELD PARK 21 EAST GARFIELD PARK 22 EAST GARFIELD PARK 23 EAST GARFIELD PARK 24 EAST GARFIELD PARK 25 EAST GARFIELD PARK 26 EAST GARFIELD PARK 27 EAST GARFIELD PARK 28 EAST GARFIELD PARK 29 EAST GARFIELD PARK 20 EAST GARFIELD PARK 21 EAST GARFIELD PARK 22 EAST GARFIELD PARK 23 EAST GARFIELD PARK 24 EAST GARFIELD PARK 25 EAST GARFIELD PARK 26 EAST GARFIELD PARK 27 EAST GARFIELD PARK 28 EAST GARFIELD PARK 28 EAST GARFIELD PARK 29 EAST GARFIELD PARK 29 EAST GARFIELD PARK 20 EAST GARFIELD PARK 20 EAST GARFIELD PARK 21 EAST GARFIELD PARK 22 EAST GARFIELD PARK 23 EAST GARFIELD PARK 24 EAST GARFIELD PARK 26 EAST GARFIELD PARK 27 EAST GARFIELD PARK 28 EAST GARFIELD PARK 28 EAST GARFIELD PARK 29 EAST GARFIELD PARK 20 EAST GARFIELD PARK 20 EAST GARFIELD PARK 21 EAST GARFIELD PARK 22 EAST GARFIELD PARK 23 EAST GARFIELD PARK 24 EAST GARFIELD PARK 26 EAST GARFIELD PARK 27 EAST GARFIELD PARK 28 EAST GARFIELD PARK 28 EAST GARFIELD PARK 29 EAST GARFIELD PARK 29 EAST GARFIELD PARK 20 EAST GARFIELD PARK 21 EAST GARFIELD PARK 22 EAST GARFIELD PARK 21 EAST GARFIELD PARK | Unverified Partially Verified Partially Verified Partially Verified Verified Verified Unverified Verified Verified Verified Verified Unverified Unverified Unverified Unverified Unverified Unverified Unverified Unverified | 4/11/2003 |
| 17-18-320-067-0000 17-18-320-030-0000 17-18-320-039-0000 16-10-403-017-0000 16-09-323-022-0000 16-09-313-004-0000 16-09-313-004-0000 16-10-106-003-0000 16-10-106-009-0000 16-10-318-001-0000 16-13-3404-027-0000 16-13-326-006-0000 16-13-326-006-0000 16-13-326-006-0000 16-13-326-038-0000 17-20-116-006-0000 16-13-326-038-0000 16-13-326-038-0000 16-13-10-021-00000 16-13-10-012-00000 16-13-10-012-00000 16-13-10-012-00000000000000000000000000000 | 2128 W OGDEN AVE 2126 W OGDEN AVE 2134 W OGDEN AVE 4054 W CARROLL AVE 44 N LATROBE AVE 223 N LATROBE AVE 152 N LAPORTE AVE 4700 W SUPPRIOR ST 4655 W HURON ST 4733 W ERIE ST 4733 W ERIE ST 179 N CICERO AVE 2738 W LEXINGTON ST 3530 W ADAMS ST 1115 S ALBANY AVE 20 S SACRAMENTO BLVD 1413 S ASHLAND AVE 3048 W ROOSEVELT RD 43 S ALBANY AVE | Owned by City V Owned by City Y Owned by City Y Owned by City Y Owned by City - | PD 30 PD 30 PD 30 RS-3 RS-3 RS-3 RT-4 RS-3 RS-3 B3-2 RT-4 RM-5 RT-4 RT-4 PD 896 CL-3 RT-4 | 28 WEST GARFIELD PARK 28 NEAR WEST SIDE 28 NEAR WEST SIDE 28 NEAR WEST SIDE 28 WEST GARRIELD PARK 28 AUSTIN 28 EAST GARFIELD PARK 28 NEAR WEST SIDE 28 NORTH LAWNDALE 28 NORTH LAWNDALE 28 EAST GARFIELD PARK | Unverified Partially Verified Partially Verified Partially Verified Verified Verified Unverified Verified Verified Unverified Unverified Unverified Unverified Unverified Unverified Unverified Unverified Unverified | 4/11/2003 |
| 17-18-320-067-0000 17-18-320-030-0000 17-18-320-039-0000 16-10-403-017-0000 16-09-323-022-0000 16-09-313-004-0000 16-09-313-004-0000 16-10-100-036-00000 16-10-100-0010-00000 16-10-106-010-00000 16-10-106-010-00000 16-13-404-027-00000 16-13-102-0010-000000000000000000000000000 | 2128 W OGDEN AVE 2126 W OGDEN AVE 2134 W OGDEN AVE 4054 W CARROLL AVE 44 N LATROBE AVE 223 N LATROBE AVE 152 N LAPORTE AVE 4700 W SUPERIOR ST 4655 W HURON ST 4735 W ERIE ST 4733 W ERIE ST 179 N CICERO AVE 2738 W LEXINGTON ST 3530 W ADAMS ST 1115 A LIBANY AVE 20 S SACRAMENTO BLVD 1413 S ASHLAND AVE 3048 W ROOSEVELT RD 43 S ALBANY AVE 1128 S SACRAMENTO BLVD 1128 S SACRAMENTO BLVD | Owned by City - Owned by City Y Owned by City Y Owned by City Y Owned by City - | PD 30 PD 30 RS-3 RS-3 RS-3 RT-4 RS-3 RS-3 RT-4 RS-3 RT-4 RM-5 RT-4 RT-4 RT-4 RT-4 RT-4 RT-4 RT-4 RT-4 | 28 WEST GARFIELD PARK 28 NEAR WEST SIDE 28 NEAR WEST SIDE 28 NEAR WEST SIDE 28 WEST GARFIELD PARK 28 AUSTIN 28 EAST GARFIELD PARK 29 EAST GARFIELD PARK 29 EAST GARFIELD PARK 20 EAST GARFIELD PARK 20 EAST GARFIELD PARK 21 EAST GARFIELD PARK 22 NORTH LAWNDALE 23 NORTH LAWNDALE 24 NORTH LAWNDALE 25 NORTH LAWNDALE 26 NORTH LAWNDALE 27 NORTH LAWNDALE 28 NORTH LAWNDALE 28 NORTH LAWNDALE | Unverified Partially Verified Partially Verified Partially Verified Verified Verified Unverified Verified Verified Verified Verified Unverified | 4/11/2003 |
| 17-18-320-067-0000 17-18-320-030-0000 17-18-320-039-0000 16-10-403-017-0000 16-09-323-022-0000 16-09-313-004-0000 16-09-416-023-0000 16-10-100-0000 16-10-106-009-0000 16-10-318-001-0000 16-113-3404-027-0000 16-13-326-006-0000 16-13-326-006-0000 16-13-326-038-0000 17-20-116-006-0000 16-13-326-038-0000 16-13-326-038-0000 16-13-326-038-0000 16-13-327-028-0000 16-13-327-028-0000 16-13-328-029-0000 16-13-328-029-0000 16-13-328-029-0000 16-15-328-029-0000 | 2128 W OGDEN AVE 2126 W OGDEN AVE 2134 W OGDEN AVE 4054 W CARROLL AVE 44 N LATROBE AVE 223 N LATROBE AVE 152 N LAPORTE AVE 152 N LAPORTE AVE 4700 W SUPERIOR ST 4755 W HURON ST 4733 W ERIE ST 179 N CICERO AVE 2738 W LEXINGTON ST 3530 W ADAMS ST 1115 S ALBANY AVE 20 S SACRAMENTO BLVD 1413 S ASHLAND AVE 3048 W ROOSEVELT RD 43 S ALBANY AVE 1128 S SACRAMENTO BLVD 1140 S RICHMOND ST | Owned by City Y Owned by City - | PD 30 PD 30 PD 30 RS-3 RS-3 RS-3 RT-4 RS-3 RS-3 RT-4 RS-3 RS-2 RT-4 RT-4 PD 896 C1-3 RT-4 RT-4 RT-4 RT-4 RT-4 RT-4 RT-4 RT-4 | 28 WEST GARFIELD PARK 28 NEAR WEST SIDE 28 NEAR WEST SIDE 28 NEAR WEST SIDE 28 WEST GARRIELD PARK 28 AUSTIN 28 EAST GARFIELD PARK 28 NORTH LAWNDALE 28 EAST GARFIELD PARK 28 NORTH LAWNDALE 28 RORTH LAWNDALE 28 EAST GARFIELD PARK 28 NORTH LAWNDALE 28 RORTH LAWNDALE 28 NORTH LAWNDALE | Unverified Partially Verified Partially Verified Partially Verified Verified Verified Unverified | 4/11/2003 |
| 17-18-320-067-0000 17-18-320-030-0000 17-18-320-039-0000 16-10-403-017-0000 16-09-323-022-0000 16-09-313-004-0000 16-09-313-004-0000 16-10-100-036-0000 16-10-106-010-0000 16-10-106-010-0000 16-13-3404-027-0000 16-13-3102-032-0000 16-13-102-032-0000 16-13-326-006-0000 16-13-326-006-0000 16-13-326-006-0000 16-13-327-028-0000 16-13-328-038-0000 16-13-328-038-0000 16-13-328-038-0000 16-13-328-038-0000 16-13-328-038-0000 16-13-328-038-0000 16-13-328-038-0000 16-13-102-00000 16-13-328-038-0000 16-13-328-038-0000 16-13-102-00000 16-13-328-038-0000 16-13-328-038-0000 16-13-328-038-0000 16-13-328-038-0000 16-13-328-038-0000 16-13-328-038-0000 16-13-328-038-0000 16-13-328-038-0000 16-13-328-038-0000 16-13-328-038-0000 16-13-328-038-0000 16-13-328-038-0000 16-13-328-038-0000 | 2128 W OGDEN AVE 2126 W OGDEN AVE 2134 W OGDEN AVE 4054 W CARROLL AVE 44 N LATROBE AVE 223 N LATROBE AVE 152 N LAPORTE AVE 152 N LAPORTE AVE 4700 W SUPERIOR ST 4655 W HURON ST 4735 W ERIE ST 4733 W ERIE ST 1739 N CICERO AVE 2738 W LEXINGTON ST 3530 W ADAMS ST 1115 S ALBANY AVE 20 S SACRAMENTO BLVD 1413 S ASHLAND AVE 3048 W ROOSEVELT RD 43 S ALBANY AVE 1128 S SACRAMENTO BLVD 1140 S RICHMOND ST 4359 W MONROE ST 4318 W WILCOX ST | Owned by City Owned by City Y Owned by City | PD 30 PD 30 RS-3 RS-3 RS-3 RT-4 RS-3 RT-4 RS-3 RT-4 RM-5 RT-4 RT-4 RT-4 RT-4 RT-4 RT-4 RT-4 RT-4 | 28 WEST GARFIELD PARK 28 NEAR WEST SIDE 28 NEAR WEST SIDE 28 NEAR WEST SIDE 28 WEST GARRIELD PARK 28 AUSTIN 28 EAST GARFIELD PARK 28 NORTH LAWNDALE 28 EAST GARFIELD PARK 28 NORTH LAWNDALE 28 WEST GARFIELD PARK | Unverified Partially Verified Partially Verified Partially Verified Verified Verified Unverified | 4/11/2003 |
| 17-18-320-067-0000 17-18-320-030-0000 17-18-320-039-0000 16-10-403-017-0000 16-09-323-022-0000 16-09-313-004-0000 16-10-100-036-0000 16-10-100-036-0000 16-10-100-0000 16-10-106-010-0000 16-11-106-010-0000 16-13-404-027-0000 16-13-404-027-0000 16-13-102-007-0000 16-13-102-007-0000 16-13-102-007-0000 16-13-102-007-0000 16-13-102-007-0000 16-13-102-007-0000 16-13-203-00000 16-13-203-00000 16-13-203-00000 16-13-204-003-00000 16-13-205-0000000000000000000000000000000000 | 2128 W OGDEN AVE 2126 W OGDEN AVE 2134 W OGDEN AVE 4054 W CARROLL AVE 44 N LATROBE AVE 223 N LATROBE AVE 152 N LAPORTE AVE 4700 W SUPERIOR ST 4655 W HURON ST 4735 W ERIE ST 4733 W ERIE ST 179 N CICERO AVE 2738 W LEXINGTON ST 3530 W ADAMS ST 1115 S ALBANY AVE 20 S SACRAMENTO BLVD 1413 S ASHLAND AVE 3048 W ROOSEVELT RD 43 S ALBANY AVE 1128 S SACRAMENTO BLVD 1140 S RICHMOND ST 4359 W MONROE ST 4318 W WILCOX ST 4110 W WILCOX ST | Owned by City Y Owned by City - | PD 30 PD 30 RS-3 RS-3 RS-3 RT-4 RS-3 RS-3 RT-4 RS-3 RT-4 RM-5 RT-4 RT-4 RT-4 RT-4 RT-4 RT-4 RT-4 RT-4 | 28 WEST GARFIELD PARK 28 NEAR WEST SIDE 28 NEAR WEST SIDE 28 NEAR WEST SIDE 28 WEST GARFIELD PARK 28 AUSTIN 28 EAST GARFIELD PARK 28 EAST GARFIELD PARK 28 NORTH LAWNDALE 28 WEST GARFIELD PARK 28 WEST GARFIELD PARK 28 WEST GARFIELD PARK 28 WEST GARFIELD PARK | Unverified Partially Verified Partially Verified Partially Verified Verified Verified Unverified Verified Verified Verified Verified Unverified | 4/11/2003 |
| 17-18-320-067-0000 17-18-320-030-0000 17-18-320-039-0000 16-10-403-017-0000 16-09-323-022-0000 16-09-313-004-0000 16-09-416-023-0000 16-10-100-036-0000 16-10-100-036-0000 16-10-106-009-0000 16-10-318-001-0000 16-13-3404-027-0000 16-13-3404-027-0000 16-13-326-006-0000 16-13-326-003-0000 16-13-326-038-0000 16-13-326-038-0000 16-13-320-0000 16-13-320-0000 16-13-320-0000 16-13-320-0000 16-13-320-0000 16-13-320-0000 16-13-320-0000 16-13-320-0000 16-13-320-0000 16-13-320-0000 16-13-320-0000 16-13-320-0000 16-13-320-0000 16-15-204-001-0000 16-15-204-001-0000 16-15-204-001-0000 16-15-204-001-0000 16-15-204-001-0000 16-15-204-001-0000 16-15-204-001-0000 16-15-204-001-0000 | 2128 W OGDEN AVE 2126 W OGDEN AVE 2134 W OGDEN AVE 4054 W CARROLL AVE 44 N LATROBE AVE 223 N LATROBE AVE 152 N LAPORTE AVE 152 N LAPORTE AVE 4700 W SUPERIOR ST 4755 W HIRON ST 4733 W ERIE ST 179 N CICERO AVE 2738 W LEXINGTON ST 3530 W ADAMS ST 1115 S ALBANY AVE 20 S SACRAMENTO BLVD 1413 S ASHLAND AVE 3048 W ROOSEVELT RD 43 S ALBANY AVE 1128 S SACRAMENTO BLVD 1140 S RICHMOND ST 4359 W MONROE ST 4318 W WILCOX ST 4110 W WILCOX ST 4104 W MILCOX ST 4110 W WILCOX ST 4048 W ADAMS ST | Owned by City Y Owned by City - | PD 30 PD 30 RS-3 RS-3 RS-3 RT-4 RS-3 RT-4 RS-3 RS-3 RT-4 RS-3 RT-4 RT-4 RT-4 RT-4 RT-4 RT-4 RT-4 RT-4 | 28 WEST GARFIELD PARK 28 NEAR WEST SIDE 28 NEAR WEST SIDE 28 NEAR WEST SIDE 28 WEST GARRIELD PARK 28 AUSTIN 28 EAST GARFIELD PARK 28 EAST GARFIELD PARK 28 EAST GARFIELD PARK 28 NORTH LAWNDALE 28 AUSTIN 28 AUSTIN 29 AUSTIN 29 AUSTIN 20 AUSTIN 20 AUSTIN 20 AUSTIN 21 AUSTIN 22 AUSTIN 23 AUSTIN 24 AUSTIN 25 AUSTIN 26 AUSTIN 27 AUSTIN 28 AUSTIN 28 AUSTIN 28 AUSTIN 29 AUSTIN 20 AUSTIN 20 AUSTIN 20 AUSTIN 21 AUSTIN 22 AUSTIN 23 AUSTIN 24 AUSTIN 25 AUSTIN 26 AUSTIN 27 AUSTIN 27 AUSTIN 28 AUSTIN 28 AUSTIN 28 AUSTIN 29 AUSTIN 20 AUSTIN 20 AUSTIN 20 AUSTIN 20 AUSTIN 21 AUSTIN 21 AUSTIN 22 AUSTIN 23 AUSTIN 24 AUSTIN 25 AUSTIN 26 AUSTIN 27 AUSTIN 28 A | Unverified Partially Verified Partially Verified Partially Verified Verified Verified Unverified | 4/11/2003 |
| 17-18-320-067-0000 17-18-320-030-0000 17-18-320-039-0000 16-10-403-017-0000 16-09-323-022-0000 16-09-313-004-0000 16-10-100-036-0000 16-10-100-036-0000 16-10-100-0000 16-10-106-010-0000 16-11-106-010-0000 16-13-404-027-0000 16-13-404-027-0000 16-13-102-007-0000 16-13-102-007-0000 16-13-102-007-0000 16-13-102-007-0000 16-13-102-007-0000 16-13-102-007-0000 16-13-203-00000 16-13-203-00000 16-13-203-00000 16-13-204-003-00000 16-13-205-0000000000000000000000000000000000 | 2128 W OGDEN AVE 2126 W OGDEN AVE 2134 W OGDEN AVE 4054 W CARROLL AVE 44 N LATROBE AVE 223 N LATROBE AVE 152 N LAPORTE AVE 4700 W SUPERIOR ST 4655 W HURON ST 4735 W ERIE ST 4733 W ERIE ST 179 N CICERO AVE 2738 W LEXINGTON ST 3530 W ADAMS ST 1115 S ALBANY AVE 20 S SACRAMENTO BLVD 1413 S ASHLAND AVE 3048 W ROOSEVELT RD 43 S ALBANY AVE 1128 S SACRAMENTO BLVD 1140 S RICHMOND ST 4359 W MONROE ST 4318 W WILCOX ST 4110 W WILCOX ST | Owned by City Y Owned by City - | PD 30 PD 30 RS-3 RS-3 RS-3 RT-4 RS-3 RS-3 RT-4 RS-3 RT-4 RM-5 RT-4 RT-4 RT-4 RT-4 RT-4 RT-4 RT-4 RT-4 | 28 WEST GARFIELD PARK 28 NEAR WEST SIDE 28 NEAR WEST SIDE 28 NEAR WEST SIDE 28 WEST GARFIELD PARK 28 AUSTIN 28 EAST GARFIELD PARK 28 EAST GARFIELD PARK 28 NORTH LAWNDALE 28 WEST GARFIELD PARK 28 WEST GARFIELD PARK 28 WEST GARFIELD PARK 28 WEST GARFIELD PARK | Unverified Partially Verified Partially Verified Partially Verified Verified Verified Unverified Verified Verified Verified Verified Unverified | 4/11/2003 |
| 17-18-320-067-0000 17-18-320-030-0000 17-18-320-039-0000 16-10-403-017-0000 16-09-323-022-0000 16-09-313-004-0000 16-09-416-023-0000 16-10-100-036-0000 16-10-100-036-0000 16-10-106-009-0000 16-10-318-001-0000 16-13-3404-027-0000 16-13-3404-027-0000 16-13-326-006-0000 16-13-326-003-0000 16-13-326-038-0000 16-13-326-038-0000 16-13-320-0000 16-13-320-0000 16-13-320-0000 16-13-320-0000 16-13-320-0000 16-13-320-0000 16-13-320-0000 16-13-320-0000 16-13-320-0000 16-13-320-0000 16-13-320-0000 16-13-320-0000 16-13-320-0000 16-15-204-001-0000 16-15-204-001-0000 16-15-204-001-0000 16-15-204-001-0000 16-15-204-001-0000 16-15-204-001-0000 16-15-204-001-0000 16-15-204-001-0000 | 2128 W OGDEN AVE 2126 W OGDEN AVE 2134 W OGDEN AVE 4054 W CARROLL AVE 44 N LATROBE AVE 223 N LATROBE AVE 152 N LAPORTE AVE 152 N LAPORTE AVE 4700 W SUPERIOR ST 4755 W HIRON ST 4733 W ERIE ST 179 N CICERO AVE 2738 W LEXINGTON ST 3530 W ADAMS ST 1115 S ALBANY AVE 20 S SACRAMENTO BLVD 1413 S ASHLAND AVE 3048 W ROOSEVELT RD 43 S ALBANY AVE 1128 S SACRAMENTO BLVD 1140 S RICHMOND ST 4359 W MONROE ST 4318 W WILCOX ST 4110 W WILCOX ST 4104 W MILCOX ST 4110 W WILCOX ST 4048 W ADAMS ST | Owned by City Y Owned by City - | PD 30 PD 30 RS-3 RS-3 RS-3 RT-4 RS-3 RT-4 RS-3 RS-3 RT-4 RS-3 RT-4 RT-4 RT-4 RT-4 RT-4 RT-4 RT-4 RT-4 | 28 WEST GARFIELD PARK 28 NEAR WEST SIDE 28 NEAR WEST SIDE 28 NEAR WEST SIDE 28 WEST GARRIELD PARK 28 AUSTIN 28 EAST GARFIELD PARK 28 EAST GARFIELD PARK 28 EAST GARFIELD PARK 28 NORTH LAWNDALE 28 AUSTIN 28 AUSTIN 29 AUSTIN 29 AUSTIN 20 AUSTIN 20 AUSTIN 20 AUSTIN 21 AUSTIN 22 AUSTIN 23 AUSTIN 24 AUSTIN 25 AUSTIN 26 AUSTIN 27 AUSTIN 28 AUSTIN 28 AUSTIN 28 AUSTIN 29 AUSTIN 20 AUSTIN 20 AUSTIN 20 AUSTIN 21 AUSTIN 22 AUSTIN 23 AUSTIN 24 AUSTIN 25 AUSTIN 26 AUSTIN 27 AUSTIN 27 AUSTIN 28 AUSTIN 28 AUSTIN 28 AUSTIN 29 AUSTIN 20 AUSTIN 20 AUSTIN 20 AUSTIN 20 AUSTIN 21 AUSTIN 21 AUSTIN 22 AUSTIN 23 AUSTIN 24 AUSTIN 25 AUSTIN 26 AUSTIN 27 AUSTIN 28 A | Unverified Partially Verified Partially Verified Partially Verified Verified Verified Unverified | 4/11/2003 |
| 17-18-320-067-0000 17-18-320-030-0000 17-18-320-030-0000 16-10-403-017-0000 16-09-323-022-0000 16-09-313-004-0000 16-10-100-036-0000 16-10-100-036-0000 16-10-100-0000 16-10-106-010-0000 16-10-106-010-0000 16-13-404-027-0000 16-13-404-027-0000 16-13-102-007-0000 16-13-102-007-0000 16-13-102-007-0000 16-13-102-007-0000 16-13-102-007-0000 16-13-102-007-0000 16-13-208-0000 16-13-208-0000 16-13-208-0000 16-13-208-0000 16-13-208-0000 16-13-208-0000 16-13-208-0000 16-13-208-0000 16-13-208-0000 16-15-208-0010000 16-15-208-0010000 16-15-208-0010000 16-15-208-0010000 16-15-208-0010000 16-15-208-0010000 16-15-208-0010000 16-15-208-0010000 16-15-208-0010000 16-15-208-0010000 | 2128 W OGDEN AVE 2126 W OGDEN AVE 2134 W OGDEN AVE 4054 W CARROLL AVE 44 N LATROBE AVE 223 N LATROBE AVE 152 N LAPORTE AVE 4700 W SUPERIOR ST 4655 W HURON ST 4735 W ERIE ST 4733 W ERIE ST 179 N CICERO AVE 2738 W LEXINGTON ST 3530 W ADAMS ST 1115 S ALBANY AVE 20 S SACRAMENTO BLVD 1413 S ASHLAND AVE 3048 W ROOSEVELT RD 43 S ALBANY AVE 1128 S SACRAMENTO BLVD 1140 S RICHMOND ST 4359 W MONROE ST 4318 W WILCOX ST 4048 W ADAMS ST 4010 W WILCOX ST 4048 W ADAMS ST 4010 W WILCOX ST 4048 W ADAMS ST 4010 W WILCOX ST 4048 W ADAMS ST 40110 W WILCOX ST 4048 W ADAMS ST 40110 W WILCOX ST 40110 W CHOURON ST | Owned by City Y Owned by City - | PD 30 PD 30 RS-3 RS-3 RT-4 RS-3 RT-4 RS-3 RT-4 RT-4 RT-4 RT-4 RT-4 RT-4 RT-4 RT-4 | 28 WEST GARFIELD PARK 28 NEAR WEST SIDE 28 NEAR WEST SIDE 28 NEAR WEST SIDE 28 WEST GARRIELD PARK 28 AUSTIN 28 EAST GARFIELD PARK 28 NORTH LAWNDALE 28 EAST GARFIELD PARK 28 NORTH LAWNDALE 28 NORTH LAWNDALE 28 NORTH LAWNDALE 28 NORTH LAWNDALE 28 WEST GARFIELD PARK | Unverified Partially Verified Partially Verified Partially Verified Verified Verified Unverified | 4/11/2003 |
| 17-18-320-067-0000 17-18-320-030-0000 17-18-320-039-0000 16-10-403-017-0000 16-09-323-022-0000 16-09-313-004-0000 16-09-416-023-0000 16-10-100-036-0000 16-10-100-036-0000 16-10-106-009-0000 16-13-18-001-0000 16-13-18-001-0000 16-13-18-001-0000 16-13-18-001-0000 16-13-102-007-0000 16-13-326-008-0000 16-13-326-008-0000 16-13-326-008-0000 16-13-326-008-0000 16-13-327-008-0000 16-13-328-029-0000 16-13-328-029-0000 16-15-204-001-0000 16-15-204-001-0000 16-15-204-001-0000 16-15-204-001-0000 16-15-204-001-0000 16-15-208-0000 16-15-208-0000 16-15-208-0000 16-15-208-0000 16-15-208-0000 16-15-213-027-00000 16-15-213-027-00000 16-15-213-027-00000 16-15-213-027-00000 16-15-213-027-00000 16-15-213-027-00000 16-15-213-027-00000 16-15-313-1039-00000 | 2128 W OGDEN AVE 2126 W OGDEN AVE 2134 W OGDEN AVE 4054 W CARROLL AVE 44 N LATROBE AVE 223 N LATROBE AVE 152 N LAPORTE AVE 152 N LAPORTE AVE 4700 W SUPERIOR ST 4755 W ERIE ST 4733 W ERIE ST 179 N CICERO AVE 2738 W LEXINGTON ST 3530 W ADAMS ST 1115 S ALBANY AVE 20 S SACRAMENTO BLVD 30 S SACRAMENTO BLVD 1413 S ASHLAND AVE 3048 W ROOSEVELT RD 4359 W MONROE ST 4318 W WILCOX ST 4110 W WILCOX ST 4110 W WILCOX ST 4104 W ADAMS ST 4218 W JACKSON BLVD 850 W FLOURNOY ST 2810 W ADAMS ST 4218 W JACKSON BLVD 850 W FLOURNOY ST 2810 W ADAMS ST 4218 W JACKSON BLVD 850 W FLOURNOY ST 2810 W ROOSEVELT RD | Owned by City Y Owned by City - | PD 30 PD 30 RS-3 RS-3 RS-3 RT-4 RS-3 RT-4 RS-3 RS-3 RT-4 RM-5 RT-4 RT-4 RT-4 RT-4 RT-4 RT-4 RT-4 RT-4 | 28 WEST GARFIELD PARK 28 NEAR WEST SIDE 28 NEAR WEST SIDE 28 NEAR WEST SIDE 28 WEST GARRIELD PARK 28 AUSTIN 28 EAST GARFIELD PARK 28 NORTH LAWNDALE 28 EAST GARFIELD PARK 28 NORTH LAWNDALE 28 NORTH LAWNDALE 28 WEST GARRIELD PARK 28 AUST GARRIELD PAR | Unverified Partially Verified Partially Verified Partially Verified Verified Verified Unverified | 4/11/2003 |
| 17-18-320-067-0000 17-18-320-030-0000 17-18-320-030-0000 15-10-403-017-0000 16-09-323-022-0000 16-09-313-004-0000 16-10-100-036-0000 16-10-100-036-0000 16-10-106-010-0000 16-10-106-010-0000 16-13-3404-027-0000 16-13-3102-032-0000 16-13-3102-032-0000 16-13-326-006-0000 16-13-326-006-0000 16-13-326-006-0000 16-13-326-006-0000 16-13-327-028-0000 16-13-327-028-0000 16-13-328-009-0000 16-15-204-001-0000 16-15-204-001-0000 16-15-204-001-0000 16-15-204-001-0000 16-15-210-028-0000 16-15-210-028-0000 16-15-210-028-0000 16-15-210-028-0000 16-15-210-028-0000 16-15-210-030-0000 16-15-210-030-0000 16-15-210-030-0000 16-15-303-025-00000 16-13-3303-025-00000 16-13-3303-00000 16-14-111-028-00000 16-16-13-3100000000000000000000000000000 | 2128 W OGDEN AVE 2126 W OGDEN AVE 2134 W OGDEN AVE 4054 W CARROLL AVE 44 N LATROBE AVE 223 N LATROBE AVE 122 N LAPORTE AVE 152 N LAPORTE AVE 4700 W SUPERIOR ST 4655 W HURON ST 4735 W ERIE ST 4733 W ERIE ST 179 N CICERO AVE 2738 W LEXINGTON ST 3530 W ADAMS ST 1115 S ALBANY AVE 20 S SACRAMENTO BLVD 1413 S ASHLAND AVE 3048 W ROOSEVELT RD 435 AUR AND AVE 1128 S SACRAMENTO BLVD 1140 S RICHMOND ST 4359 W MONROE ST 4318 W WILCOX ST 4018 W JACKSON BLVD 2850 W FLOURNOY ST 2810 W FLOURNOY ST 2810 W FLOURNOY ST 2810 W ROOSEVELT RD | Owned by City - Owned by City Y Owned by City Y Owned by City Y Owned by City - | PD 30 PD 30 RS-3 RS-3 RS-3 RT-4 RS-3 RT-4 RS-3 RT-4 RT-4 RT-4 RT-4 RT-4 RT-4 RT-4 RT-4 | 28 WEST GARFIELD PARK 28 NEAR WEST SIDE 28 NEAR WEST SIDE 28 NEAR WEST SIDE 28 NEAR WEST SIDE 28 WEST GARRIELD PARK 28 AUSTIN 28 EAST GARFIELD PARK 28 NORTH LAWNDALE 28 NORTH LAWNDALE 28 NORTH LAWNDALE 28 NORTH LAWNDALE 28 WEST GARFIELD PARK 28 EAST GARFIELD PARK 28 AUST | Unverified Partially Verified Partially Verified Partially Verified Verified Verified Unverified | 4/11/2003 |
| 17-18-320-067-0000 17-18-320-030-0000 17-18-320-030-0000 16-10-403-017-0000 16-09-323-022-0000 16-09-313-004-0000 16-09-313-004-0000 16-10-100-036-00000 16-10-100-036-00000 16-10-106-0010-00000 16-10-106-010-00000 16-13-102-00000000000000000000000000000000 | 2128 W OGDEN AVE 2126 W OGDEN AVE 2134 W OGDEN AVE 4054 W CARROLL AVE 44 N LATROBE AVE 122 N LATROBE AVE 123 N LATROBE AVE 125 N LAPORTE AVE 4700 W SUPERIOR ST 4755 W HURON ST 4733 W ERIE ST 179 N CICERO AVE 2738 W LEXINGTON ST 3530 W ADAMS ST 1115 S ALBANY AVE 20 S SACRAMENTO BLVD 1413 S ASHLAND AVE 1048 W ROOSEVELT RD 43 S ALBANY AVE 1128 S SACRAMENTO BLVD 1413 S SACRAMENTO BLVD 1414 S RICHMOND ST 4359 W MONROE ST 4318 W WILCOX ST 4048 W ADAMS ST 410 W WILCOX ST 4048 W ADAMS ST 4218 W IACKSON BLVD 2850 W FLOURNOY ST 2810 W ROOSEVELT RD 343 S ABAMIN BLVD 2850 W FLOURNOY ST 2810 W ROOSEVELT RD 343 S ABAMIN BLVD 3108 W JACKSON BLVD | Owned by City Y Owned by City - | PD 30 PD 30 PD 30 RS-3 RS-3 RS-3 RT-4 RS-3 RS-3 RT-4 RS-3 RS-3 RT-4 RT-4 RT-4 RT-4 RT-4 RT-4 RT-4 RT-4 | 28 WEST GARFIELD PARK 28 NEAR WEST SIDE 28 NEAR WEST SIDE 28 NEAR WEST SIDE 28 WEST GARFIELD PARK 28 AUSTIN 28 EAST GARFIELD PARK 28 EAST GARFIELD PARK 28 EAST GARFIELD PARK 28 MEAR WEST SIDE 28 NORTH LAWNDALE 28 NORTH LAWNDALE 28 WEST GARFIELD PARK 28 NORTH LAWNDALE 28 WEST GARFIELD PARK 28 NORTH LAWNDALE 38 WEST GARFIELD PARK 38 NORTH LAWNDALE 38 NORTH LAWNDAL | Unverified Partially Verified Partially Verified Partially Verified Verified Verified Unverified Verified Verified Verified Verified Unverified | 4/11/2003 |
| 17-18-320-067-0000 17-18-320-030-0000 17-18-320-039-0000 16-10-403-017-0000 16-09-323-022-0000 16-09-313-004-0000 16-09-416-023-0000 16-10-100-036-0000 16-10-100-036-0000 16-10-106-009-0000 16-10-318-001-0000 16-13-3404-027-0000 16-13-3404-027-0000 16-13-326-005-0000 16-13-326-005-0000 16-13-326-005-0000 16-13-326-005-0000 16-13-326-005-0000 16-13-326-005-0000 16-13-326-005-0000 16-13-326-005-0000 16-13-327-028-0000 16-13-328-029-0000 16-15-204-01-0000 16-15-204-01-0000 16-15-205-0000 16-15-213-027-0000 16-15-213-027-0000 16-15-213-027-0000 16-15-213-027-0000 16-15-213-027-0000 16-13-313-039-0000 16-13-313-039-0000 16-13-313-039-0000 16-13-313-039-0000 16-13-313-039-0000 16-13-313-039-0000 16-13-313-039-0000 16-13-311-038-0000 16-13-114-038-0000 | 2128 W OGDEN AVE 2126 W OGDEN AVE 2134 W OGDEN AVE 4054 W CARROLL AVE 44 N LATROBE AVE 223 N LATROBE AVE 152 N LAPORTE AVE 152 N LAPORTE AVE 4700 W SUPERIOR ST 4755 W ERIE ST 4733 W ERIE ST 179 N CICERO AVE 2738 W LEXINGTON ST 3530 W ADAMS ST 1115 S ALBANY AVE 20 S SACRAMENTO BLVD 30 S SACRAMENTO BLVD 1413 S ASHLAND AVE 3048 W ROOSEVELT RD 435 W WILCOX ST 4110 W WILCOX ST 4110 W WILCOX ST 4110 W WILCOX ST 4128 W JACKSON BLVD 2850 W FLOURNOY ST 2810 W FROOSEVELT RD 334 S HAMILIN BLVD 3108 W JACKSON BLVD 3108 W JACKSON BLVD 3108 W JACKSON BLVD 1108 S W HIPPLE ST | Owned by City Y Owned by City - | PD 30 PD 30 RS-3 RS-3 RS-3 RT-4 RS-3 RT-4 RS-3 RS-3 RT-4 RM-5 RT-4 RT-4 RT-4 RT-4 RT-4 RT-4 RT-4 RT-4 | 28 WEST GARFIELD PARK 28 NEAR WEST SIDE 28 NEAR WEST SIDE 28 NEAR WEST SIDE 28 NEAR WEST SIDE 28 WEST GARFIELD PARK 28 AUSTIN 28 EAST GARFIELD PARK 28 EAST GARFIELD PARK 28 NEAR WEST SIDE NORTH LAWNDALE 28 NORTH LAWNDALE 28 NORTH LAWNDALE 28 WEST GARFIELD PARK 28 NORTH LAWNDALE 28 WEST GARFIELD PARK 28 ONTH LAWNDALE 28 WEST GARFIELD PARK 28 AUST GARFIELD PARK 29 AUSTIN | Unverified Partially Verified Partially Verified Partially Verified Verified Verified Unverified | 4/11/2003 |
| 17-18-320-067-0000 17-18-320-030-0000 17-18-320-030-0000 16-10-403-017-0000 16-09-323-022-0000 16-09-313-004-0000 16-09-313-004-0000 16-10-100-036-00000 16-10-100-036-00000 16-10-106-0010-00000 16-10-106-010-00000 16-13-102-00000000000000000000000000000000 | 2128 W OGDEN AVE 2126 W OGDEN AVE 2134 W OGDEN AVE 4054 W CARROLL AVE 44 N LATROBE AVE 122 N LATROBE AVE 123 N LATROBE AVE 125 N LAPORTE AVE 4700 W SUPERIOR ST 4755 W HURON ST 4733 W ERIE ST 179 N CICERO AVE 2738 W LEXINGTON ST 3530 W ADAMS ST 1115 S ALBANY AVE 20 S SACRAMENTO BLVD 1413 S ASHLAND AVE 1048 W ROOSEVELT RD 43 S ALBANY AVE 1128 S SACRAMENTO BLVD 1413 S SACRAMENTO BLVD 1414 S RICHMOND ST 4359 W MONROE ST 4318 W WILCOX ST 4048 W ADAMS ST 410 W WILCOX ST 4048 W ADAMS ST 4218 W IACKSON BLVD 2850 W FLOURNOY ST 2810 W ROOSEVELT RD 343 S ABAMIN BLVD 2850 W FLOURNOY ST 2810 W ROOSEVELT RD 343 S ABAMIN BLVD 3108 W JACKSON BLVD | Owned by City Y Owned by City - | PD 30 PD 30 PD 30 RS-3 RS-3 RS-3 RT-4 RS-3 RS-3 RT-4 RS-3 RS-3 RT-4 RT-4 RT-4 RT-4 RT-4 RT-4 RT-4 RT-4 | 28 WEST GARFIELD PARK 28 NEAR WEST SIDE 28 NEAR WEST SIDE 28 NEAR WEST SIDE 28 WEST GARFIELD PARK 28 AUSTIN 28 EAST GARFIELD PARK 28 EAST GARFIELD PARK 28 EAST GARFIELD PARK 28 MEAR WEST SIDE 28 NORTH LAWNDALE 28 NORTH LAWNDALE 28 WEST GARFIELD PARK 28 NORTH LAWNDALE 28 WEST GARFIELD PARK 28 NORTH LAWNDALE 38 WEST GARFIELD PARK 38 NORTH LAWNDALE 38 NORTH LAWNDAL | Unverified Partially Verified Partially Verified Partially Verified Verified Verified Unverified Verified Verified Verified Verified Unverified | 4/11/2003 |
| 17-18-320-067-0000 17-18-320-030-0000 17-18-320-039-0000 16-10-403-017-0000 16-09-323-022-0000 16-09-313-004-0000 16-09-416-023-0000 16-10-100-036-0000 16-10-100-036-0000 16-10-106-009-0000 16-10-318-001-0000 16-13-3404-027-0000 16-13-3404-027-0000 16-13-326-005-0000 16-13-326-005-0000 16-13-326-005-0000 16-13-326-005-0000 16-13-326-005-0000 16-13-326-005-0000 16-13-326-005-0000 16-13-326-005-0000 16-13-327-028-0000 16-13-328-029-0000 16-15-204-01-0000 16-15-204-01-0000 16-15-205-0000 16-15-213-027-0000 16-15-213-027-0000 16-15-213-027-0000 16-15-213-027-0000 16-15-213-027-0000 16-13-313-039-0000 16-13-313-039-0000 16-13-313-039-0000 16-13-313-039-0000 16-13-313-039-0000 16-13-313-039-0000 16-13-313-039-0000 16-13-311-038-0000 16-13-114-038-0000 | 2128 W OGDEN AVE 2126 W OGDEN AVE 2134 W OGDEN AVE 4054 W CARROLL AVE 44 N LATROBE AVE 223 N LATROBE AVE 152 N LAPORTE AVE 152 N LAPORTE AVE 4700 W SUPERIOR ST 4755 W ERIE ST 4733 W ERIE ST 179 N CICERO AVE 2738 W LEXINGTON ST 3530 W ADAMS ST 1115 S ALBANY AVE 20 S SACRAMENTO BLVD 30 S SACRAMENTO BLVD 1413 S ASHLAND AVE 3048 W ROOSEVELT RD 435 W WILCOX ST 4110 W WILCOX ST 4110 W WILCOX ST 4110 W WILCOX ST 4128 W JACKSON BLVD 2850 W FLOURNOY ST 2810 W FROOSEVELT RD 334 S HAMILIN BLVD 3108 W JACKSON BLVD 3108 W JACKSON BLVD 3108 W JACKSON BLVD 1108 S W HIPPLE ST | Owned by City Y Owned by City - | PD 30 PD 30 RS-3 RS-3 RS-3 RT-4 RS-3 RT-4 RS-3 RS-3 RT-4 RM-5 RT-4 RT-4 RT-4 RT-4 RT-4 RT-4 RT-4 RT-4 | 28 WEST GARFIELD PARK 28 NEAR WEST SIDE 28 NEAR WEST SIDE 28 NEAR WEST SIDE 28 NEAR WEST SIDE 28 WEST GARFIELD PARK 28 AUSTIN 28 EAST GARFIELD PARK 28 EAST GARFIELD PARK 28 NEAR WEST SIDE NORTH LAWNDALE 28 NORTH LAWNDALE 28 NORTH LAWNDALE 28 WEST GARFIELD PARK 28 NORTH LAWNDALE 28 WEST GARFIELD PARK 28 ONTH LAWNDALE 28 WEST GARFIELD PARK 28 AUST GARFIELD PARK 28 A | Unverified Partially Verified Partially Verified Partially Verified Verified Verified Unverified | 4/11/2003 |
| 17-18-320-067-0000 17-18-320-030-0000 17-18-320-030-0000 15-10-403-017-0000 16-09-323-022-0000 16-09-313-004-0000 16-10-100-036-0000 16-10-100-036-0000 16-10-106-010-0000 16-10-106-010-0000 16-13-3404-027-0000 16-13-3102-032-0000 16-13-326-006-0000 16-13-326-006-0000 16-13-326-006-0000 16-13-326-006-0000 16-13-327-028-0000 16-13-327-028-0000 16-13-328-009-0000 16-13-328-009-0000 16-15-204-001-0000 16-15-204-001-0000 16-15-211-028-0000 16-15-211-028-0000 16-15-211-028-0000 16-15-13-037-00000 16-15-13-037-00000 16-15-13-037-00000 16-15-13-037-00000 16-15-13-037-00000 16-13-13-13-03-00000 16-13-113-036-00000 16-13-113-036-00000 16-15-211-028-00000 16-15-211-028-00000 16-15-13-13-030-00000 16-15-13-13-030-00000 16-15-13-13-030-00000 16-15-13-13-030-00000 16-15-13-13-030-00000 | 2128 W OGDEN AVE 2126 W OGDEN AVE 2134 W OGDEN AVE 4054 W CARROLL AVE 44 N LATROBE AVE 223 N LATROBE AVE 122 N LAPORTE AVE 152 N LAPORTE AVE 4700 W SUPERIOR ST 4655 W HURON ST 4735 W ERIE ST 4733 W ERIE ST 179 N CICERO AVE 2738 W LEXINGTON ST 3530 W ADAMS ST 1115 S ALBANY AVE 20 S SACRAMENTO BLVD 304 S SACRAMENTO BLVD 1413 S ASHLAND AVE 3048 W ROOSEVELT RD 435 AUBANY AVE 1128 S SACRAMENTO BLVD 1140 S RICHMOND ST 4359 W MONROE ST 4318 W WILCOX ST 4018 W JACKSON BLVD 2850 W FLOURNOY ST 2810 W ROOSEVELT RD 334 S HAMILIN BLVD 3108 W JACKSON BLVD 2850 W FLOURNOY ST 2810 W ROOSEVELT RD 334 S HAMILIN BLVD 3108 W JACKSON BLVD 3108 W JACKSON BLVD 3148 S WHIPPLE ST 4156 W GLADYS AVE | Owned by City V Owned by City Y Owned by City Y Owned by City Y Owned by City S | PD 30 PD 30 RS-3 RS-3 RS-3 RT-4 RS-3 RT-4 RS-3 RT-4 RT-4 RT-4 RT-4 RT-4 RT-4 RT-4 RT-4 | 28 WEST GARFIELD PARK 28 NEAR WEST SIDE 28 NEAR WEST SIDE 28 NEAR WEST SIDE 28 WEST GARFIELD PARK 28 AUSTIN 28 EAST GARFIELD PARK 28 EAST GARFIELD PARK 28 EAST GARFIELD PARK 28 EAST GARFIELD PARK 28 NORTH LAWNDALE 28 WEST GARFIELD PARK 28 LAST GARFIELD PARK 28 LAST GARFIELD PARK 28 EAST GARFIELD PARK | Unverified Partially Verified Partially Verified Partially Verified Verified Verified Unverified Verified Verified Verified Verified Verified Unverified | 4/11/2003 |
| 17-18-320-067-0000 17-18-320-030-0000 17-18-320-039-0000 16-10-403-017-0000 16-09-323-022-0000 16-09-313-004-0000 16-09-416-023-0000 16-10-100-036-0000 16-10-106-009-0000 16-10-106-009-0000 16-10-318-001-0000 16-13-3404-027-0000 16-13-3404-027-0000 16-13-326-006-0000 16-13-326-006-0000 16-13-326-006-0000 16-13-326-006-0000 16-13-327-028-0000 16-13-327-028-0000 16-13-328-009-0000 16-13-328-009-0000 16-13-328-009-0000 16-13-328-009-0000 16-13-328-009-0000 16-15-204-037-00000 16-15-204-037-00000 16-15-213-027-00000 16-15-213-027-00000 16-15-213-037-00000 16-15-213-037-00000 16-13-311-038-00000 16-13-311-038-00000 16-13-311-038-00000 16-13-311-038-00000 16-13-311-038-00000 16-13-311-038-00000 16-13-311-038-00000 16-13-113-038-00000 16-13-113-038-00000 16-13-113-038-00000 16-13-113-038-00000 16-13-113-038-00000 16-13-113-038-00000 16-13-113-038-00000 16-13-113-038-00000 16-13-113-038-00000 16-13-113-038-000000 16-13-113-038-000000 16-13-113-038-0000000000000000000000000000 | 2128 W OGDEN AVE 2126 W OGDEN AVE 2134 W OGDEN AVE 4054 W CARROLL AVE 44 N LATROBE AVE 223 N LATROBE AVE 152 N LAPORTE AVE 152 N LAPORTE AVE 152 N LAPORTE AVE 153 W ERIE ST 179 N CICERO AVE 2738 W ERIE ST 179 N CICERO AVE 2738 W LEXINGTON ST 3530 W ADAMS ST 1115 S ALBANY AVE 20 S SACRAMENTO BLVD 30 S SACRAMENTO BLVD 1413 S ASHLAND AVE 3048 W ROOSEVELT RD 43 S ALBANY AVE 1128 S SACRAMENTO BLVD 1140 S RICHMOND ST 4359 W MONROE ST 4318 W WILCOX ST 4110 W WILCOX ST 4018 W JACKSON BLVD 2850 W FLOURNOY ST 2810 W FLOURNOY ST 2810 W FLOURNOY ST 2810 W ROOSEVELT RD 334 S HAMILIN BLVD 3148 S WHIPPLE ST 4156 W GLADDYS AVE 271 N PULASKI RD 4028 W MAYPOLE AVE | Owned by City Y Owned by City S | PD 30 PD 30 RS-3 RS-3 RS-3 RT-4 RS-3 RT-4 RS-3 RS-3 RT-4 RM-5 RT-4 RT-4 RT-4 RT-4 RT-4 RT-4 RT-4 RT-4 | 28 WEST GARFIELD PARK 28 NEAR WEST SIDE 28 NEAR WEST SIDE 28 NEAR WEST SIDE 28 NEAR WEST SIDE 28 WEST GARFIELD PARK 28 AUSTIN 28 EAST GARFIELD PARK 28 EAST GARFIELD PARK 28 NEAR WEST SIDE NORTH LAWNDALE 28 NORTH LAWNDALE 28 NORTH LAWNDALE 28 WEST GARFIELD PARK 28 CAST GARFIELD PARK 28 AUST GARFIELD PARK 38 AUSTIN GARFIELD PARK 39 AUSTIN GARFIELD PARK 39 AUSTIN GARFIELD PARK 30 AUSTIN GARFIELD PARK 31 AUSTIN GARFIELD PARK 32 AUSTIN GARFIELD PARK 33 AUSTIN GARFIELD PARK 34 AUSTIN GARFIELD PARK 35 AUSTIN GARFIELD PARK 36 AUSTIN GARFIELD PARK 37 AUSTIN GARFIELD PARK 38 AUSTIN GAR | Unverified Partially Verified Partially Verified Partially Verified Verified Verified Unverified | 4/11/2003 |
| 17-18-320-067-0000 17-18-320-030-0000 17-18-320-030-0000 15-10-403-017-0000 16-09-323-022-0000 16-09-313-004-0000 16-10-100-036-0000 16-10-100-036-0000 16-10-106-010-0000 16-10-106-010-0000 16-11-38-001-0000 16-13-318-001-0000 16-13-3102-032-0000 16-13-3102-032-0000 16-13-326-006-0000 16-13-326-006-0000 16-13-326-006-0000 16-13-326-006-0000 16-13-327-028-0000 16-13-327-028-0000 16-13-328-009-0000 16-15-204-001-0000 16-15-204-001-0000 16-15-210-028-0000 16-15-13-02-0000 16-15-13-02-0000 16-15-13-03-0000 16-15-13-03-0000 16-15-13-03-0000 16-15-13-13-03-0000 16-15-13-13-03-0000 16-15-13-13-03-0000 16-15-13-13-03-0000 16-15-13-10-020000 16-15-11-028-0000 16-15-11-028-0000 16-15-11-028-0000 16-15-11-028-0000 16-15-11-028-0000 16-11-10-10-00000 16-15-11-00-000000 16-11-10-00-00000 16-11-10-00-00000 16-11-10-00-00000 16-11-10-00-00000 | 2128 W OGDEN AVE 2126 W OGDEN AVE 2134 W OGDEN AVE 4054 W CARROLL AVE 44 N LATROBE AVE 223 N LATROBE AVE 122 N LAPORTE AVE 152 N LAPORTE AVE 4700 W SUPERIOR ST 4655 W HURON ST 4735 W ERIE ST 4733 W ERIE ST 179 N CICERO AVE 2738 W LEXINGTON ST 3530 W ADAMS ST 1115 S ALBANY AVE 20 S SACRAMENTO BLVD 30 S SACRAMENTO BLVD 1413 S ASHLAND AVE 3048 W ROOSEVELT RD 43 S ALBANY AVE 1128 S SACRAMENTO BLVD 1140 S RICHMOND ST 4359 W MONROE ST 4318 W WILCOX ST 4018 W MILCOX ST 4018 W ADAMS ST 4218 W JACKSON BLVD 2850 W FLOURNOY ST 2810 W ROOSEVELT RD 334 S HAMILIN BLVD 3108 W JACKSON BLVD 2850 W FLOURNOY ST 2810 W ROOSEVELT RD 334 S HAMILIN BLVD 3108 W JACKSON BLVD 148 S WHIPPLE ST 4156 W GLADYS AVE 271 N PULASKI RD 4028 W MALPOLE AVE 3262 W WALNUT ST | Owned by City Y Owned by City - | PD 30 PD 30 RS-3 RS-3 RS-3 RT-4 RS-3 RT-4 RS-3 RT-4 RT-4 RT-4 RT-4 RT-4 RT-4 RT-4 RT-4 | 28 WEST GARFIELD PARK 28 NEAR WEST SIDE 28 NEAR WEST SIDE 28 NEAR WEST SIDE 28 WEST GARFIELD PARK 28 AUSTIN 28 EAST GARFIELD PARK 28 EAST GARFIELD PARK 28 EAST GARFIELD PARK 28 NORTH LAWNDALE 28 WEST GARFIELD PARK 28 LAST GARFIELD PARK 28 WEST GARFIELD PARK | Unverified Partially Verified Partially Verified Partially Verified Verified Verified Unverified Verified Verified Verified Verified Unverified Partially Verified Partially Verified | 4/11/2003 |
| 17-18-320-067-0000 17-18-320-030-0000 17-18-320-039-0000 16-10-403-017-0000 16-09-323-022-0000 16-09-313-004-0000 16-09-416-023-0000 16-10-100-0000 16-10-105-001-0000 16-10-106-009-0000 16-10-318-001-0000 16-13-3404-027-0000 16-13-3404-027-0000 16-13-326-006-0000 16-13-326-006-0000 16-13-326-038-0000 16-13-320-0000 16-13-320-0000 16-13-326-038-0000 16-13-326-038-0000 16-13-329-0000 16-13-329-0000 16-13-329-0000 16-13-329-0000 16-13-329-0000 16-13-329-0000 16-13-329-0000 16-13-329-0000 16-15-204-037-0000 16-15-204-037-0000 16-15-213-027-0000 16-15-213-037-0000 16-13-331-039-0000 16-13-331-036-0000 16-13-3114-030-0000 16-13-1305-004-0000 16-15-13-005-0000 16-13-1305-004-0000 16-15-13-05-004-0000 16-11-10-06-038-0000 16-11-10-06-038-0000 16-11-1410-06-0000 16-11-1410-06-00000 16-11-1410-06-038-0000 | 2128 W OGDEN AVE 2126 W OGDEN AVE 2134 W OGDEN AVE 4054 W CARROLL AVE 44 N LATROBE AVE 223 N LATROBE AVE 152 N LAPORTE AVE 152 N LAPORTE AVE 152 N LAPORTE AVE 153 W ERIE ST 179 N CICERO AVE 2738 W ERIE ST 179 N CICERO AVE 2738 W LEXINGTON ST 3530 W ADAMS ST 1115 S ALBANY AVE 20 S SACRAMENTO BLVD 1413 S ASHLAND AVE 30 S SACRAMENTO BLVD 1413 S ASHLAND AVE 128 S SACRAMENTO BLVD 1413 S ASHLAND AVE 128 S SACRAMENTO BLVD 1413 S ALBANY AVE 128 S SACRAMENTO BLVD 1413 S ALBANY AVE 128 S SACRAMENTO BLVD 1410 W ROOSEVELT RD 1435 W WILCOX ST 1410 W WILCOX ST 1410 W WILCOX ST 14218 W JACKSON BLVD 2850 W FLOURNOY ST 2810 W ROOSEVELT RD 334 S HAMILIN BLVD 3108 W JACKSON BLVD 148 S WHIPPLE ST 14156 W GLADYS AVE 271 N PULASKI RD 14028 W MAYPOLE AVE 362 W WALNUT ST 1418 W LAKE ST | Owned by City Y Owned by City - | PD 30 PD 30 PD 30 RS-3 RS-3 RS-3 RT-4 RS-3 RS-3 RT-4 RS-3 RS-2 RT-4 RT-4 PD 896 C1-3 RT-4 RT-4 RT-4 RT-4 RT-4 RT-4 RT-4 RT-4 | 28 WEST GARFIELD PARK 28 NEAR WEST SIDE 28 NEAR WEST SIDE 28 NEAR WEST SIDE 28 WEST GARFIELD PARK 28 AUSTIN 29 AUSTIN 20 AUSTIN 20 AUSTIN 20 AUSTIN 21 AUSTIN 22 AUSTIN 23 AUSTIN 24 AUSTIN 25 AUSTIN 26 AUSTIN 27 AUSTIN 28 AUSTIN 28 AUSTIN 28 AUSTIN 28 AUSTIN 28 EAST GARFIELD PARK 28 EAST GARFIELD PARK 28 EAST GARFIELD PARK 29 NORTH LAWNDALE 20 EAST GARFIELD PARK 20 WEST GARFIELD PARK 20 WEST GARFIELD PARK 21 WEST GARFIELD PARK 22 WEST GARFIELD PARK 23 WEST GARFIELD PARK 24 WEST GARFIELD PARK 25 WEST GARFIELD PARK 26 WEST GARFIELD PARK 27 EAST GARFIELD PARK 28 WEST GARFIELD PARK 28 WEST GARFIELD PARK 28 EAST GARFIELD PARK 28 EAST GARFIELD PARK 28 WEST GARFIELD PARK 28 | Unverified Partially Verified Partially Verified Partially Verified Verified Verified Unverified Verified Verified Verified Unverified | 4/11/2003 |
| 17-18-320-067-0000 17-18-320-030-0000 17-18-320-039-0000 16-10-403-017-0000 16-09-323-022-0000 16-09-313-004-0000 16-10-100-036-0000 16-10-100-036-0000 16-10-106-010-0000 16-10-106-010-0000 16-13-102-0000 16-13-302-0000 16-13-326-006-0000 16-13-326-006-0000 16-13-326-006-0000 16-13-326-006-0000 16-13-326-006-0000 16-13-326-006-0000 16-13-326-006-0000 16-13-326-006-0000 16-13-326-006-0000 16-13-326-006-0000 16-13-326-006-0000 16-13-328-009-0000 16-13-328-009-0000 16-13-328-009-0000 16-15-204-013-0000 16-15-204-013-0000 16-15-213-027-0000 16-15-213-027-0000 16-15-213-026-0000 16-13-13-03-0000 16-13-13-03-0000 16-13-13-03-0000 16-13-13-03-0000 16-13-13-03-0000 16-13-13-03-0000 16-13-13-03-0000 16-13-13-03-0000 16-13-13-03-0000 16-13-13-03-0000 16-11-108-00000 16-11-108-00000 16-11-408-067-00000 16-10-406-038-0000 16-10-406-038-0000 | 2128 W OGDEN AVE 2126 W OGDEN AVE 2134 W OGDEN AVE 4054 W CARROLL AVE 44 N LATROBE AVE 223 N LATROBE AVE 152 N LAPORTE AVE 152 N LAPORTE AVE 152 N LAPORTE AVE 153 W ERIE ST 1733 W ERIE ST 1733 W ERIE ST 1733 W ERIE ST 1739 N CICERO AVE 2738 W LEXINGTON ST 3530 W ADAMS ST 1115 S ALBANY AVE 20 S SACRAMENTO BLVD 30 S SACRAMENTO BLVD 1413 S ASHLAND AVE 3048 W ROOSEVELT RD 43 S ALBANY AVE 1128 S SACRAMENTO BLVD 1140 S RICHMOND ST 4359 W MONNOE ST 4318 W WILCOX ST 4110 W WILCOX ST 4218 W JACKSON BLVD 2850 W FLOURNOY ST 2810 W ROOSEVELT RD 334 S HAMILIN BLVD 148 S WHIPPLE ST 158 W WILCOX ST 159 W JACKSON BLVD 148 S WHIPPLE ST 159 W GOOSEVELT RD 150 W JACKSON BLVD 148 S WHIPPLE ST 150 W GLADVS AVE 271 N PULASKI RD 160 W DLAPSKI RD 160 W AVPOLE AVE 1628 W WALNUT ST 1118 W LAKE ST 16124 W LAKE ST | Owned by City Y Owned by City S | PD 30 PD 30 RS-3 RS-3 RS-3 RT-4 RS-3 RS-3 RT-4 RS-3 RS-3 RT-4 RT-4 RT-4 RT-4 RT-4 RT-4 RT-4 RT-4 | 28 WEST GARFIELD PARK 28 NEAR WEST SIDE 28 NEAR WEST SIDE 28 NEAR WEST SIDE 28 WEST GARRIELD PARK 28 AUSTIN 29 AUSTIN 20 AUSTIN 20 AUSTIN 20 AUSTIN 21 AUSTIN 22 AUSTIN 23 AUSTIN 24 AUSTIN 25 AUSTIN 26 AUSTIN 27 AUSTIN 28 EAST GARFIELD PARK 28 NORTH LAWNDALE 28 EAST GARFIELD PARK 29 NORTH LAWNDALE 20 NORTH LAWNDALE 20 NORTH LAWNDALE 21 WEST GARFIELD PARK 22 WEST GARFIELD PARK 23 WEST GARFIELD PARK 24 WEST GARFIELD PARK 25 WEST GARFIELD PARK 26 WEST GARFIELD PARK 27 MEST GARFIELD PARK 28 WEST GARFIELD PARK 28 WEST GARFIELD PARK 29 NORTH LAWNDALE 20 NORTH LAWNDALE 21 AUSTIGNARY 22 AUSTIGNARY 23 AUSTIGNARY 24 AUSTIGNARY 25 AUSTIGNARY 26 AUSTIGNARY 27 AUSTIGNARY 28 WEST GARFIELD PARK 28 AUST GARFIELD PARK 28 AUST GARFIELD PARK 29 AUSTIGNARY 29 AUSTIGNARY 20 AUSTIGNARY 20 AUSTIGNARY 21 AUSTIGNARY 22 AUSTIGNARY 23 AUSTIGNARY 24 AUSTIGNARY 25 AUSTIGNARY 26 AUSTIGNARY 27 AUSTIGNARY 28 AUSTIGNARY 28 AUSTIGNARY 29 AUSTIGNARY 29 AUSTIGNARY 29 AUSTIGNARY 20 AUSTIGNARY 20 AUSTIGNARY 21 AUSTIGNARY 22 AUSTIGNARY 23 AUSTIGNARY 24 AUSTIGNARY 25 AUSTIGNARY 26 AUSTIGNARY 27 AUSTIGNARY 28 AUSTIGNARY 28 AUSTIGNARY 29 AUSTIGNARY 20 AUSTIGNARY 20 AUSTIGNARY 21 AUSTIGNARY 21 AUSTIGNARY 21 AUSTIGNARY 21 AUSTIGNARY 21 AUSTIGNARY 21 AUSTIGNARY 22 AUSTIGNARY 23 AUSTIGNARY 24 AUSTIGNARY 25 AUSTIGNARY 26 AUSTIGNARY 27 AUSTIGNARY 28 AUSTIGNARY 28 AUSTIGNARY 28 AUSTIGNARY 29 AUSTIGNARY 29 AUSTIGNARY 20 AUSTIGNARY 20 AUSTIGNARY 20 AUSTIGNARY 21 AUSTIGNARY 22 AUSTIGNARY 26 AUSTIGNARY 27 AUSTIGNARY 28 AUSTIGNARY 28 AUSTIGNARY 28 AUSTIGNARY 29 AUSTIGNARY 20 AUSTIGNARY 20 AUSTIGNARY 20 AUSTIGNARY 21 AUSTIGN | Unverified Partially Verified Partially Verified Partially Verified Verified Verified Unverified | 4/11/2003 |
| 17-18-320-067-0000 17-18-320-030-0000 17-18-320-030-0000 15-10-403-017-0000 16-09-323-022-0000 16-09-313-004-0000 16-10-100-036-0000 16-10-100-036-0000 16-10-106-010-0000 16-10-106-010-0000 16-10-138-001-0000 16-13-3404-027-0000 16-13-3404-027-0000 16-13-326-006-0000 16-13-326-006-0000 16-13-326-006-0000 16-13-326-006-0000 16-13-326-006-0000 16-13-327-028-0000 16-13-328-009-0000 16-13-328-009-0000 16-15-204-001-0000 16-15-210-028-0000 16-15-210-028-0000 16-15-210-028-0000 16-15-11-028-0000 16-15-11-028-0000 16-15-11-028-0000 16-15-11-028-0000 16-15-11-028-0000 16-15-11-028-0000 16-15-11-028-0000 16-11-10-06-00000 16-15-11-06-06-0000 16-11-10-06-00000 16-11-10-06-00000 16-11-10-06-00000 16-11-10-06-00000 16-11-10-06-000000 16-11-10-06-038-00000 16-11-10-06-038-00000 16-11-10-06-038-00000 16-11-11-05-000000 16-11-11-05-000000 16-11-11-05-000000 | 2128 W OGDEN AVE 2126 W OGDEN AVE 2134 W OGDEN AVE 4054 W CARROLL AVE 44 N LATROBE AVE 223 N LATROBE AVE 122 N LAPORTE AVE 152 N LAPORTE AVE 4700 W SUPERIOR ST 4655 W HURON ST 4735 W ERIE ST 4733 W ERIE ST 179 N CICERO AVE 2738 W LEXINGTON ST 3530 W ADAMS ST 1115 S ALBANY AVE 20 S SACRAMENTO BLVD 30 S SACRAMENTO BLVD 1413 S ASHLAND AVE 3048 W ROOSEVELT RD 43 S ALBANY AVE 1128 S SACRAMENTO BLVD 1140 S RICHMOND ST 4359 W MONROE ST 4318 W WILCOX ST 4010 W WILCOX ST 4010 W WILCOX ST 4010 W ORD SEVELT RD 33 A S HAMILIN BLVD 3108 W JACKSON BLVD 2850 W FLOURNOY ST 2810 W ROOSEVELT RD 334 S HAMILIN BLVD 3108 W JACKSON BLVD 148 S W HIPPLE ST 4156 W GLADYS AVE 271 N PULASKI RD 4028 W MAYPOLE AVE 3212 N LAKE ST 4118 W LAKE ST | Owned by City Y Owned by City - | PD 30 PD 30 RS-3 RS-3 RS-3 RT-4 RS-3 RT-4 RS-3 RT-4 RT-4 RT-4 RT-4 RT-4 RT-4 RT-4 RT-4 | 28 WEST GARFIELD PARK 28 NEAR WEST SIDE 28 NEAR WEST SIDE 28 NEAR WEST SIDE 28 WEST GARFIELD PARK 28 AUSTIN 29 AUSTIN 20 AUSTIN 20 AUSTIN 20 AUSTIN 21 AUSTIN 22 AUSTIN 23 AUSTIN 24 AUSTIN 25 AUSTIN 26 AUSTIN 27 AUSTIN 28 AUSTIN 28 AUSTIN 28 EAST GARFIELD PARK 28 EAST GARFIELD PARK 28 EAST GARFIELD PARK 29 EAST GARFIELD PARK 20 NORTH LAWNDALE 20 NORTH LAWNDALE 21 NORTH LAWNDALE 22 NORTH LAWNDALE 23 NORTH LAWNDALE 24 WEST GARFIELD PARK 25 WEST GARFIELD PARK 26 WEST GARFIELD PARK 27 WEST GARFIELD PARK 28 WEST GARFIELD PARK 28 WEST GARFIELD PARK 29 WEST GARFIELD PARK 20 WEST GARFIELD PARK 21 EAST GARFIELD PARK 22 EAST GARFIELD PARK 23 WEST GARFIELD PARK 24 WEST GARFIELD PARK 25 WEST GARFIELD PARK 26 WEST GARFIELD PARK 27 WEST GARFIELD PARK 28 WEST GARFIELD PARK 29 WEST GARFIELD PARK 29 EAST GARFIELD PARK 20 METATOR 21 | Unverified Partially Verified Partially Verified Partially Verified Verified Verified Unverified Verified Verified Verified Unverified | 4/11/2003 |
| 17-18-320-067-0000 17-18-320-030-0000 17-18-320-039-0000 16-10-403-017-0000 16-09-323-022-0000 16-09-313-004-0000 16-10-100-036-0000 16-10-100-036-0000 16-10-106-010-0000 16-10-106-010-0000 16-13-102-0000 16-13-302-0000 16-13-326-006-0000 16-13-326-006-0000 16-13-326-006-0000 16-13-326-006-0000 16-13-326-006-0000 16-13-326-006-0000 16-13-326-006-0000 16-13-326-006-0000 16-13-326-006-0000 16-13-326-006-0000 16-13-326-006-0000 16-13-328-009-0000 16-13-328-009-0000 16-13-328-009-0000 16-15-204-013-0000 16-15-204-013-0000 16-15-213-027-0000 16-15-213-027-0000 16-15-213-026-0000 16-13-13-03-0000 16-13-13-03-0000 16-13-13-03-0000 16-13-13-03-0000 16-13-13-03-0000 16-13-13-03-0000 16-13-13-03-0000 16-13-13-03-0000 16-13-13-03-0000 16-13-13-03-0000 16-11-108-00000 16-11-108-00000 16-11-408-067-00000 16-10-406-038-0000 16-10-406-038-0000 | 2128 W OGDEN AVE 2126 W OGDEN AVE 2134 W OGDEN AVE 4054 W CARROLL AVE 44 N LATROBE AVE 223 N LATROBE AVE 152 N LAPORTE AVE 152 N LAPORTE AVE 152 N LAPORTE AVE 153 W ERIE ST 1733 W ERIE ST 1733 W ERIE ST 1733 W ERIE ST 1739 N CICERO AVE 2738 W LEXINGTON ST 3530 W ADAMS ST 1115 S ALBANY AVE 20 S SACRAMENTO BLVD 30 S SACRAMENTO BLVD 1413 S ASHLAND AVE 3048 W ROOSEVELT RD 43 S ALBANY AVE 1128 S SACRAMENTO BLVD 1140 S RICHMOND ST 4359 W MONNOE ST 4318 W WILCOX ST 4110 W WILCOX ST 4218 W JACKSON BLVD 2850 W FLOURNOY ST 2810 W ROOSEVELT RD 334 S HAMILIN BLVD 148 S WHIPPLE ST 158 W WILCOX ST 159 W JACKSON BLVD 148 S WHIPPLE ST 159 W GOOSEVELT RD 150 W JACKSON BLVD 148 S WHIPPLE ST 150 W GLADVS AVE 271 N PULASKI RD 160 W DLAPSKI RD 160 W AVPOLE AVE 1628 W WALNUT ST 1118 W LAKE ST 16124 W LAKE ST | Owned by City Y Owned by City S | PD 30 PD 30 RS-3 RS-3 RS-3 RT-4 RS-3 RS-3 RT-4 RS-3 RS-3 RT-4 RT-4 RT-4 RT-4 RT-4 RT-4 RT-4 RT-4 | 28 WEST GARFIELD PARK 28 NEAR WEST SIDE 28 NEAR WEST SIDE 28 NEAR WEST SIDE 28 WEST GARRIELD PARK 28 AUSTIN 29 AUSTIN 20 AUSTIN 20 AUSTIN 20 AUSTIN 21 AUSTIN 22 AUSTIN 23 AUSTIN 24 AUSTIN 25 AUSTIN 26 AUSTIN 27 AUSTIN 28 AUSTIN 29 AUSTIN 20 AUSTIN 20 AUSTIN 20 AUSTIN 21 AUSTIN 22 AUSTIN 23 AUSTIN 24 AUSTIN 25 AUSTIN 26 AUSTIN 27 AUSTIN 27 AUSTIN 28 AUSTIN 28 AUST GARFIELD PARK 28 WEST GARFIELD PARK 28 WEST GARFIELD PARK 28 AUST GARFIELD PARK 29 AUSTIN 20 AUSTIN 20 AUSTIN 21 AUSTIN 22 AUSTIN 23 AUSTIN 24 AUSTIN 25 AUSTIN 26 AUSTIN 27 AUSTIN 27 AUSTIN 28 AUSTIN 28 AUSTIN 29 AUSTIN 29 AUSTIN 20 AUSTIN 20 AUSTIN 20 AUSTIN 21 AUSTIN 21 AUSTIN 22 AUSTIN 23 AUSTIN 24 AUSTIN 25 AUSTIN 26 AUSTIN 27 AUSTIN 28 AUSTIN 28 AUSTIN 28 AUSTIN 28 AUSTIN 29 AUSTIN 20 AUSTIN 21 AUSTIN 22 AUSTIN 23 AUSTIN 24 AUSTIN 25 AUSTIN 26 AUSTIN 26 AUSTIN 27 AUSTIN 27 AUSTIN 28 AUSTIN 28 AUSTIN 28 AUSTIN 28 AUSTIN 29 AUSTIN 29 AUSTIN 20 AUSTIN 21 AUSTIN 21 AUSTIN 21 AUSTIN 21 AUSTIN 21 AUSTIN 28 AUSTIN 28 AUSTIN 28 AUSTIN 28 AUSTIN 29 AUSTIN 29 AUSTIN 20 AUSTIN | Unverified Partially Verified Partially Verified Partially Verified Verified Verified Unverified | 4/11/2003 |
| 17-18-320-067-0000 17-18-320-030-0000 17-18-320-030-0000 15-10-403-017-0000 16-09-323-022-0000 16-09-313-004-0000 16-10-100-036-0000 16-10-100-036-0000 16-10-106-010-0000 16-10-106-010-0000 16-10-138-001-0000 16-13-3404-027-0000 16-13-3404-027-0000 16-13-326-006-0000 16-13-326-006-0000 16-13-326-006-0000 16-13-326-006-0000 16-13-326-006-0000 16-13-327-028-0000 16-13-328-009-0000 16-13-328-009-0000 16-15-204-001-0000 16-15-210-028-0000 16-15-210-028-0000 16-15-210-028-0000 16-15-11-028-0000 16-15-11-028-0000 16-15-11-028-0000 16-15-11-028-0000 16-15-11-028-0000 16-15-11-028-0000 16-15-11-028-0000 16-11-10-06-00000 16-15-11-06-06-0000 16-11-10-06-00000 16-11-10-06-00000 16-11-10-06-00000 16-11-10-06-00000 16-11-10-06-000000 16-11-10-06-038-00000 16-11-10-06-038-00000 16-11-10-06-038-00000 16-11-11-05-000000 16-11-11-05-000000 16-11-11-05-000000 | 2128 W OGDEN AVE 2126 W OGDEN AVE 2134 W OGDEN AVE 4054 W CARROLL AVE 44 N LATROBE AVE 223 N LATROBE AVE 122 N LAPORTE AVE 152 N LAPORTE AVE 4700 W SUPERIOR ST 4655 W HURON ST 4735 W ERIE ST 4733 W ERIE ST 179 N CICERO AVE 2738 W LEXINGTON ST 3530 W ADAMS ST 1115 S ALBANY AVE 20 S SACRAMENTO BLVD 30 S SACRAMENTO BLVD 1413 S ASHLAND AVE 3048 W ROOSEVELT RD 43 S ALBANY AVE 1128 S SACRAMENTO BLVD 1140 S RICHMOND ST 4359 W MONROE ST 4318 W WILCOX ST 4010 W WILCOX ST 4010 W WILCOX ST 4010 W ORD SEVELT RD 33 A S HAMILIN BLVD 3108 W JACKSON BLVD 2850 W FLOURNOY ST 2810 W ROOSEVELT RD 334 S HAMILIN BLVD 3108 W JACKSON BLVD 148 S W HIPPLE ST 4156 W GLADYS AVE 271 N PULASKI RD 4028 W MAYPOLE AVE 3212 N LAKE ST 4118 W LAKE ST | Owned by City Y Owned by City - | PD 30 PD 30 RS-3 RS-3 RS-3 RT-4 RS-3 RT-4 RS-3 RT-4 RT-4 RT-4 RT-4 RT-4 RT-4 RT-4 RT-4 | 28 WEST GARFIELD PARK 28 NEAR WEST SIDE 28 NEAR WEST SIDE 28 NEAR WEST SIDE 28 WEST GARFIELD PARK 28 AUSTIN 29 AUSTIN 20 AUSTIN 20 AUSTIN 20 AUSTIN 21 AUSTIN 22 AUSTIN 23 AUSTIN 24 AUSTIN 25 AUSTIN 26 AUSTIN 27 AUSTIN 28 AUSTIN 28 AUSTIN 28 EAST GARFIELD PARK 28 EAST GARFIELD PARK 28 EAST GARFIELD PARK 29 EAST GARFIELD PARK 20 NORTH LAWNDALE 20 NORTH LAWNDALE 21 NORTH LAWNDALE 22 NORTH LAWNDALE 23 NORTH LAWNDALE 24 WEST GARFIELD PARK 25 WEST GARFIELD PARK 26 WEST GARFIELD PARK 27 WEST GARFIELD PARK 28 WEST GARFIELD PARK 28 WEST GARFIELD PARK 29 WEST GARFIELD PARK 20 WEST GARFIELD PARK 21 EAST GARFIELD PARK 22 EAST GARFIELD PARK 23 WEST GARFIELD PARK 24 WEST GARFIELD PARK 25 WEST GARFIELD PARK 26 WEST GARFIELD PARK 27 WEST GARFIELD PARK 28 WEST GARFIELD PARK 29 WEST GARFIELD PARK 29 EAST GARFIELD PARK 20 METATOR 21 | Unverified Partially Verified Partially Verified Partially Verified Verified Verified Unverified Verified Verified Verified Unverified | 4/11/2003 |
| 17-18-320-067-0000 17-18-320-030-0000 17-18-320-039-0000 16-10-403-017-0000 16-09-323-022-0000 16-09-313-004-0000 16-09-416-023-0000 16-10-106-003-0000 16-10-106-009-0000 16-10-106-009-0000 16-13-3404-027-0000 16-13-3404-027-0000 16-13-326-006-0000 16-13-326-006-0000 16-13-326-038-0000 16-13-326-038-0000 16-13-326-038-0000 16-13-326-038-0000 16-13-326-038-0000 16-13-326-038-0000 16-13-326-038-0000 16-13-328-029-0000 16-13-328-029-0000 16-13-328-029-0000 16-15-204-037-0000 16-15-210-03-0000 16-15-213-03-0000 16-15-213-03-0000 16-13-3114-030-0000 16-13-3110-03-0000 16-13-310-03-0000 16-13-310-03-0000 16-13-310-03-0000 16-13-13-10-03-0000 16-13-13-10-03-0000 16-13-13-10-03-0000 16-13-13-10-03-0000 16-13-13-10-03-0000 16-13-13-10-03-0000 16-11-410-05-00000 16-11-410-05-00000 16-10-405-037-0000 16-11-410-05-00000 16-11-410-05-00000 16-11-410-05-00000 16-11-410-05-00000 16-11-410-05-00000 16-11-410-05-00000 16-11-410-05-00000 16-11-410-05-00000 16-11-410-05-00000 16-11-410-05-00000 16-11-410-05-00000 16-11-410-05-037-0000 | 2128 W OGDEN AVE 2126 W OGDEN AVE 2134 W OGDEN AVE 4054 W CARROLL AVE 44 N LATROBE AVE 223 N LATROBE AVE 152 N LAPORTE AVE 152 N LAPORTE AVE 152 N LAPORTE AVE 152 N LAPORTE AVE 153 W ERIE ST 179 N CICERO AVE 2738 W ERIE ST 179 N CICERO AVE 2738 W LEXINGTON ST 3530 W ADAMS ST 1115 S ALBANY AVE 20 S SACRAMENTO BLVD 30 S SACRAMENTO BLVD 1413 S ASHLAND AVE 3048 W ROOSEVELT RD 43 S ALBANY AVE 1128 S SACRAMENTO BLVD 1140 S RICHMOND ST 4359 W MONROE ST 4318 W WILCOX ST 4010 W MONROE ST 4318 W JACKSON BLVD 2850 W FLOURNOY ST 2810 W ROOSEVELT RD 334 S HAMILIN BLVD 148 S WHIPPLE ST 1416 W GLADYS AVE 217 N PULASKI RD 4028 W MAYPOLE AVE 4250 W WALNUT ST 4118 W LAKE ST 4118 W LAKE ST 4118 W LAKE ST 4121 N W LAKE ST 4121 N KEDZIE AVE | Owned by City Y Owned by City S | PD 30 PD 30 PD 30 RS-3 RS-3 RS-3 RT-4 RS-3 RS-3 RT-4 RS-3 RS-2 RT-4 RT-4 PD 896 C1-3 RT-4 RT-4 RT-4 RT-4 RT-4 RT-4 RT-4 RT-4 | 28 WEST GARFIELD PARK 28 NEAR WEST SIDE 28 NEAR WEST SIDE 28 NEAR WEST SIDE 28 NEAR WEST SIDE 28 WEST GARFIELD PARK 28 AUSTIN 28 EAST GARFIELD PARK 28 EAST GARFIELD PARK 28 EAST GARFIELD PARK 28 EAST GARFIELD PARK 28 NORTH LAWNDALE 28 EAST GARFIELD PARK 28 NORTH LAWNDALE 28 EAST GARFIELD PARK 28 WEST GARFIELD PARK 28 EAST GARFIELD PARK 28 WEST GARFIELD PARK 29 WEST GARFIELD PARK 29 WEST GARFIELD PARK 20 WEST GARFIELD P | Unverified Partially Verified Partially Verified Partially Verified Verified Verified Unverified | 4/11/2003 |
| 17-18-320-067-0000 17-18-320-030-0000 17-18-320-039-0000 16-10-403-017-0000 16-09-323-022-0000 16-09-313-004-0000 16-10-100-036-0000 16-10-100-036-0000 16-10-106-010-0000 16-10-106-010-0000 16-13-102-0000 16-13-304-027-0000 16-13-3102-027-0000 16-13-3102-007-0000 16-13-326-006-0000 16-13-326-006-0000 16-13-326-006-0000 16-13-326-006-0000 16-13-326-006-0000 16-13-326-006-0000 16-13-326-006-0000 16-13-326-006-0000 16-13-326-006-0000 16-13-326-006-0000 16-13-326-006-0000 16-13-326-006-0000 16-15-204-010-0000 16-15-204-011-0000 16-15-204-011-0000 16-15-213-0000 16-15-13-10-0000 16-15-13-10-0000 16-15-13-10-0000 16-11-11-036-0000 16-11-11-036-0000 16-11-11-036-0000 16-11-11-036-0000 16-11-14-08-070-0000 16-11-14-08-070-0000 16-11-413-05-070-0000 16-11-413-05-070-0000 16-11-413-05-070-0000 16-11-413-05-070-0000 16-11-413-05-070-0000 16-11-413-05-0000 16-11-413-05-00000 16-11-413-05-00000 16-11-413-05-00000 16-11-413-05-00000 16-11-413-05-00000 16-11-413-05-00000 16-11-413-05-00000 16-11-413-05-00000 16-11-413-05-00000 16-11-413-05-00000 16-11-413-05-00000 16-11-413-05-00000 16-11-413-05-00000 16-11-413-05-00000 16-11-413-05-00000 16-11-413-05-00000 16-11-413-05-00000 16-11-413-05-00000 16-11-413-05-00000 16-11-413-05-00000 16-11-413-05-00000 16-11-413-05-00000 | 2128 W OGDEN AVE 2126 W OGDEN AVE 2134 W OGDEN AVE 4054 W CARROLL AVE 44 N LATROBE AVE 223 N LATROBE AVE 152 N LAPORTE AVE 152 N LAPORTE AVE 152 N LAPORTE AVE 153 W ERIE ST 1733 W ERIE ST 1733 W ERIE ST 1733 W ERIE ST 1733 W LEXINGTON ST 3530 W ADAMS ST 1115 S ALBANY AVE 20 S SACRAMENTO BLVD 30 S SACRAMENTO BLVD 1413 S ASHLAND AVE 3048 W ROOSEVELT RD 43 S ALBANY AVE 1128 S SACRAMENTO BLVD 1140 S RICHMOND ST 4359 W MONNOE ST 4318 W WILCOX ST 4318 W WILCOX ST 4318 W JACKSON BLVD 2850 W FLOURNOY ST 2810 W | Owned by City Y Owned by City S | PD 30 PD 30 RS-3 RS-3 RS-3 RT-4 RS-3 RT-4 RS-3 RT-4 RT-4 RT-4 RT-4 RT-4 RT-4 RT-4 RT-4 | 28 WEST GARFIELD PARK 28 NEAR WEST SIDE 28 NEAR WEST SIDE 28 NEAR WEST SIDE 28 NEAR WEST SIDE 28 WEST GARRIELD PARK 28 AUSTIN 28 EAST GARFIELD PARK 28 NORTH LAWNDALE 28 EAST GARFIELD PARK 28 NORTH LAWNDALE 28 NORTH LAWNDALE 28 WEST GARFIELD PARK 28 AUST GARFIELD PARK 28 WEST GARFIELD PARK 28 AUST GARFIELD PARK 28 AUST GARFIELD PARK 28 EAST GARFIELD PARK 28 EAST GARFIELD PARK 28 EAST GARFIELD PARK 28 WEST GARFIELD PARK 29 WEST GARFIELD PARK 29 WEST GARFIELD PARK 29 WEST GARFIELD PARK 29 WEST GARFIE | Unverified Partially Verified Partially Verified Partially Verified Verified Verified Unverified | 4/11/2003 |

| 16-15-115-026-0000 | 4450 W JACKSON BLVD | Owned by City | - | RT-4 | 28 WEST GARFIELD PARK | Unverified | - |
|--------------------|-----------------------------------|---------------|---|---------|------------------------|--------------------|--------------|
| 16-14-220-017-0000 | 324 S SPAULDING AVE | Owned by City | - | RM-5 | 28 EAST GARFIELD PARK | Unverified | |
| 16-15-103-016-0000 | 4458 W MONROE ST | | - | RT-4 | 28 WEST GARFIELD PARK | Unverified | |
| 16-16-208-009-0000 | 4853 W ADAMS ST | | - | RT-4 | 28 AUSTIN | Unverified | - |
| 16-12-328-011-0000 | 3127 W WARREN BLVD | Owned by City | _ | RM-5 | 28 EAST GARFIELD PARK | Unverified | _ |
| 16-10-420-036-0000 | 4124 W WASHINGTON BLVD | Owned by City | _ | RT-4 | 28 WEST GARFIELD PARK | Partially Verified | 5/12/1987 - |
| 16-11-413-050-0000 | 3212 W WASHINGTON BLVD | | - | B3-3 | 28 EAST GARFIELD PARK | | |
| | | | - | | | Partially Verified | 7/9/2018 - |
| 16-11-413-056-0000 | 3201 W MAYPOLE AVE | Owned by City | - | B3-3 | 28 EAST GARFIELD PARK | Verified | 8/17/2000 - |
| 16-10-417-022-0000 | 212 N PULASKI RD | Owned by City | - | B3-2 | 28 WEST GARFIELD PARK | Unverified | - |
| 16-10-417-006-0000 | 223 N KEYSTONE AVE | Owned by City | - | RT-4 | 28 WEST GARFIELD PARK | Unverified | - |
| 16-10-402-031-0000 | 4116 W CARROLL AVE | Owned by City | - | RS-3 | 28 WEST GARFIELD PARK | Unverified | - |
| 16-10-401-028-0000 | 4236 W CARROLL AVE | Owned by City | - | RS-3 | 28 WEST GARFIELD PARK | Unverified | - |
| 16-10-413-019-0000 | 218 N KILDARE AVE | Owned by City | - | RT-4 | 28 WEST GARFIELD PARK | Unverified | |
| 16-24-209-047-0000 | 2604 W OGDEN AVE | Owned by City | _ | PD 1430 | 28 NORTH LAWNDALE | Partially Verified | _ |
| 16-13-329-015-0000 | 1143 S RICHMOND ST | Owned by City | _ | C1-3 | 28 NORTH LAWNDALE | Verified | 1/27/1976 - |
| 16-13-331-015-0000 | 1143 S MOZART ST | Owned by City | _ | RT-4 | 28 NORTH LAWNDALE | Partially Verified | 9/25/1969 - |
| | 5056 W WASHINGTON BLVD | | | RT-4 | 28 AUSTIN | Unverified | 3/23/1303 |
| 16-09-422-019-0000 | | Owned by City | - | | | | - |
| 16-09-424-006-0000 | 4839 W WEST END AVE | Owned by City | - | RT-4 | 28 AUSTIN | Unverified | - |
| 16-09-425-030-0000 | 5132 W MADISON ST | Owned by City | - | B3-2 | 28 AUSTIN | Unverified | - |
| 16-10-105-003-0000 | 4651 W HURON ST | | - | M1-1 | 28 AUSTIN | Unverified | - |
| 16-10-106-011-0000 | 4731 W ERIE ST | Owned by City | - | RS-3 | 28 AUSTIN | Unverified | - |
| 16-10-318-005-0000 | 4739 W MAYPOLE AVE | Owned by City | - | RS-3 | 28 AUSTIN | Unverified | - |
| 17-19-213-043-0000 | 1802 W 14TH ST | Owned by City | - | PD 30 | 28 NEAR WEST SIDE | Verified | 8/1/1968 - |
| 16-09-403-032-0000 | 5152 W FULTON ST | Owned by City | - | B1-1 | 28 AUSTIN | Unverified | |
| 16-11-408-070-0000 | 3254 W WALNUT ST | Owned by City | - | RT-4 | 28 EAST GARFIELD PARK | Verified | 3/1/1978 - |
| 16-13-330-005-0000 | 1133 S FRANCISCO AVE | Owned by City | _ | RT-4 | 28 NORTH LAWNDALE | Unverified | - |
| 16-13-317-017-0000 | 3017 W ARTHINGTON ST | Owned by City | _ | RT-4 | 28 EAST GARFIELD PARK | Unverified | _ |
| 16-13-307-008-0000 | 2841 W FLOURNOY ST | | - | RT-4 | 28 EAST GARFIELD PARK | Unverified | |
| | 4013 W JACKSON BLVD | | | | | | |
| 16-15-219-017-0000 | | Owned by City | - | RT-4 | 28 WEST GARFIELD PARK | Unverified | - |
| 16-15-220-034-0000 | 4326 W VAN BUREN ST | Owned by City | - | RT-4 | 28 WEST GARFIELD PARK | Unverified | - |
| 16-15-224-030-0000 | 4336 W CONGRESS PKWY | Owned by City | - | RT-4 | 28 WEST GARFIELD PARK | Unverified | - |
| 16-13-309-002-0000 | 745 S ALBANY AVE | Owned by City | - | RT-4 | 28 EAST GARFIELD PARK | Unverified | - |
| 16-13-309-031-0000 | 3040 W POLK ST | Owned by City | - | RT-4 | 28 EAST GARFIELD PARK | Unverified | - |
| 16-14-206-002-0000 | 3359 W MONROE ST | Owned by City | - | RM-5 | 28 EAST GARFIELD PARK | Unverified | |
| 16-15-210-022-0000 | 4103 W WILCOX ST | Owned by City | _ | RT-4 | 28 WEST GARFIELD PARK | Unverified | _ |
| 16-15-210-042-0000 | 4106 W ADAMS ST | | _ | RT-4 | 28 WEST GARFIELD PARK | Unverified | _ |
| 16-15-211-029-0000 | 4046 W ADAMS ST | | _ | RT-4 | 28 WEST GARFIELD PARK | Unverified | |
| 16-13-331-008-0000 | 1123 S MOZART ST | Owned by City | | RT-4 | 28 NORTH LAWNDALE | Unverified | |
| 16-13-331-008-0000 | 1133 S MOZART ST | | | RT-4 | | | |
| | | Owned by City | - | | 28 NORTH LAWNDALE | Unverified | - |
| 16-13-331-013-0000 | 1135 S MOZART ST | Owned by City | - | RT-4 | 28 NORTH LAWNDALE | Unverified | - |
| 16-14-108-002-0000 | 3947 W JACKSON BLVD | Owned by City | - | B3-2 | 28 WEST GARFIELD PARK | Unverified | - |
| 16-15-214-002-0000 | 4153 W ADAMS ST | Owned by City | - | RT-4 | 28 WEST GARFIELD PARK | Unverified | |
| 16-15-217-043-0000 | 4206 W GLADYS AVE | Owned by City | - | RT-4 | 28 WEST GARFIELD PARK | Unverified | - |
| 16-15-217-044-0000 | 4200 W GLADYS AVE | Owned by City | - | RT-4 | 28 WEST GARFIELD PARK | Unverified | |
| 16-13-112-027-0000 | 3140 W JACKSON BLVD | Owned by City | - | RM-5 | 28 EAST GARFIELD PARK | Unverified | - |
| 16-15-123-004-0000 | 4531 W GLADYS AVE | Owned by City | _ | RT-4 | 28 WEST GARFIELD PARK | Unverified | _ |
| 16-14-113-004-0000 | 3839 W VAN BUREN ST | Owned by City | _ | RM-5 | 28 WEST GARFIELD PARK | Unverified | |
| 16-13-113-020-0000 | 140 S ALBANY AVE | Owned by City | | RT-4 | 28 EAST GARFIELD PARK | Unverified | |
| 16-13-331-031-0000 | 1144 S CALIFORNIA AVE | Owned by City | | C1-3 | 28 NORTH LAWNDALE | Verified | 8/10/1970 - |
| | | | - | | | | 8/10/1970 - |
| 16-11-411-066-0000 | 3334 W LAKE ST | Owned by City | - | M1-3 | 28 EAST GARFIELD PARK | Unverified | |
| 16-10-411-032-0000 | 4010 W MAYPOLE AVE | Owned by City | - | B3-2 | 28 WEST GARFIELD PARK | Partially Verified | 8/20/1976 - |
| 16-11-408-061-0000 | 3310 W WALNUT ST | Owned by City | - | RT-4 | 28 EAST GARFIELD PARK | Unverified | - |
| 16-11-408-062-0000 | 3308 W WALNUT ST | Owned by City | - | RT-4 | 28 EAST GARFIELD PARK | Unverified | - |
| 16-11-407-043-0000 | 3416 W WALNUT ST | Owned by City | - | RT-4 | 28 EAST GARFIELD PARK | Unverified | |
| 16-11-400-017-0000 | 3500 W CARROLL AVE | Owned by City | - | RT-4 | 28 EAST GARFIELD PARK | Partially Verified | 7/15/1981 - |
| 16-11-305-019-0000 | 256 N HARDING AVE | Owned by City | _ | M1-2 | 28 WEST GARFIELD PARK | Unverified | _ |
| 16-11-402-004-0000 | 3356 W CARROLL AVE | Owned by City | _ | M1-2 | 28 EAST GARFIELD PARK | Unverified | _ |
| 16-11-412-032-0000 | 3209 W LAKE ST | Owned by City | _ | C1-3 | 28 EAST GARFIELD PARK | Unverified | |
| 16-14-215-005-0000 | 3456 W FIFTH AVE | | | B3-3 | 28 EAST GARFIELD PARK | Unverified | |
| | | Owned by City | - | | | | - |
| 16-15-100-013-0000 | 4711 W MADISON ST | Owned by City | - | C2-2 | 28 AUSTIN | Unverified | - |
| 16-16-202-049-0000 | 22 S CICERO AVE | ,, | - | B3-2 | 28 AUSTIN | Unverified | - |
| 16-14-221-001-0000 | 339 S HOMAN AVE | | - | RM-5 | 28 EAST GARFIELD PARK | Unverified | - |
| 16-11-312-022-0000 | 3852 W MADISON ST | Owned by City | - | B3-3 | 28 WEST GARFIELD PARK | Unverified | - |
| 16-10-414-046-0000 | 204 N KEELER AVE | Owned by City | - | RT-4 | 28 WEST GARFIELD PARK | Unverified | |
| 16-24-207-033-0000 | 1347 S FAIRFIELD AVE | Owned by City | - | PD 49 | 28 NORTH LAWNDALE | Unverified | - |
| 16-10-406-008-0000 | 4141 W CARROLL AVE | Owned by City | - | RS-3 | 28 WEST GARFIELD PARK | Unverified | |
| 16-10-405-009-0000 | 4237 W CARROLL AVE | Owned by City | - | RS-3 | 28 WEST GARFIELD PARK | Unverified | - |
| 16-10-405-016-0000 | 4221 W CARROLL AVE | | _ | RS-3 | 28 WEST GARFIELD PARK | Unverified | _ |
| 16-11-405-042-0000 | 318 N KEDZIE AVE | Owned by City | _ | B3-2 | 28 EAST GARFIELD PARK | Partially Verified | 1/6/1989 - |
| 16-10-402-022-0000 | 4138 W CARROLL AVE | | - | RS-3 | 28 WEST GARFIELD PARK | Unverified | 1,0,1365 |
| 16-10-401-032-0000 | 4226 W CARROLL AVE | Owned by City | _ | RS-3 | 28 WEST GARFIELD PARK | Unverified | - |
| | | | | | | | |
| 17-17-113-004-0000 | 1228 W COTTAGE PL | | Υ | RM-5 | 28 NEAR WEST SIDE | Partially Verified | - |
| 16-24-207-034-0000 | 1351 S FAIRFIELD AVE | Owned by City | - | PD 49 | 28 NORTH LAWNDALE | Unverified | - |
| 16-24-207-074-0000 | 1364 S WASHTENAW AVE | Owned by City | - | PD 49 | 28 NORTH LAWNDALE | Unverified | - |
| 16-13-412-013-0000 | 2737 W POLK ST | | - | RT-4 | 28 EAST GARFIELD PARK | Verified | 5/22/1978 - |
| 16-11-411-052-0000 | 3207 W WALNUT ST | Owned by City | - | B3-2 | 28 EAST GARFIELD PARK | Verified | 3/24/1982 - |
| 16-11-411-002-0000 | 3355 W WALNUT ST | Owned by City | - | B3-3 | 28 EAST GARFIELD PARK | Partially Verified | 11/21/1972 - |
| 16-09-313-005-0000 | 221 N LATROBE AVE | Owned by City | - | RS-3 | 28 AUSTIN | Unverified | |
| 16-09-426-002-0000 | 5047 W WASHINGTON BLVD | Owned by City | - | RT-4 | 28 AUSTIN | Unverified | - |
| 16-10-103-039-0000 | 4602 W HURON ST | Owned by City | - | M1-1 | 28 AUSTIN | Unverified | _ |
| 16-10-327-018-0000 | 4401 W WEST END AVE | Owned by City | _ | RT-4 | 28 WEST GARFIELD PARK | Unverified | _ |
| 16-10-104-039-0000 | 4700 W ERIE ST | Owned by City | _ | RS-3 | 28 AUSTIN | Unverified | _ |
| 16-10-104-039-0000 | 4/00 W ERIE ST 4655 W HURON ST | | - | M1-1 | 28 AUSTIN 28 AUSTIN | Unverified | - |
| | | | - | | | | 40/44/4072 |
| 16-13-326-001-0000 | 1101 S ALBANY AVE | Owned by City | - | RT-4 | 28 NORTH LAWNDALE | Partially Verified | 10/11/1972 - |
| 17-19-213-039-0000 | 1812 W 14TH ST | Owned by City | - | PD 30 | 28 NEAR WEST SIDE | Verified | 5/28/1976 - |
| 16-09-400-013-0000 | 5158 W LAKE ST | , , | - | C1-3 | 28 AUSTIN | Unverified | - |
| 16-13-112-016-0000 | 3148 W JACKSON BLVD | | - | RM-5 | 28 EAST GARFIELD PARK | Unverified | - |
| 16-13-412-012-0000 | 2739 W POLK ST | Owned by City | - | RT-4 | 28 EAST GARFIELD PARK | Verified | 7/14/1975 - |
| 16-13-112-028-0000 | 3134 W JACKSON BLVD | Owned by City | - | RM-5 | 28 EAST GARFIELD PARK | Verified | 10/7/1997 - |
| 16-13-306-003-0000 | 705 S SACRAMENTO BLVD | Owned by City | - | RT-4 | 28 EAST GARFIELD PARK | Verified | 3/24/1982 - |
| 16-15-215-028-0000 | 4052 W JACKSON BLVD | | - | RT-4 | 28 WEST GARFIELD PARK | Partially Verified | 12/9/1975 - |
| 16-13-326-004-0000 | 1109 S ALBANY AVE | Owned by City | _ | RT-4 | 28 NORTH LAWNDALE | Partially Verified | 11/17/1969 - |
| | 1125 S FRANCISCO AVE | | _ | RT-4 | 28 NORTH LAWNDALE | Unverified | 11/11/1309 - |
| 16-13-330-002-0000 | | Owned by City | - | | | | - |
| 17-19-110-008-0000 | 1319 S HEATH AVE | Owned by City | | RS-3 | 28 NEAR WEST SIDE | Unverified | |
| 17-20-116-008-0000 | 1419 S ASHLAND AVE | | - | PD 896 | 28 NEAR WEST SIDE | Unverified | - |
| 16-13-107-014-0000 | 3137 W MONROE ST | Owned by City | - | RM-5 | 28 EAST GARFIELD PARK | Unverified | - |
| 16-13-326-026-0000 | 1122 S WHIPPLE ST | Owned by City | - | RT-4 | 28 NORTH LAWNDALE | Unverified | = = |
| 16-13-326-033-0000 | 1140 S WHIPPLE ST | Owned by City | - | RT-4 | 28 NORTH LAWNDALE | Unverified | |
| 16-13-101-018-0000 | 37 S ALBANY AVE | Owned by City | - | RT-4 | 28 EAST GARFIELD PARK | Unverified | |
| 16-15-132-049-0000 | 4436 W HARRISON ST | Owned by City | - | C1-2 | 28 WEST GARFIELD PARK | Unverified | - |
| 16-15-201-026-0000 | 4236 W MONROE ST | Owned by City | - | RT-4 | 28 WEST GARFIELD PARK | Unverified | |
| | | | | | | | |
| | | | | | | | |

| 46 45 000 004 0000 | | | | | | |
|----------------------------------------------------------------------------------------------------------------------------------------------------------------------------------------------------------------------------------------------------------------------------------------------------------------------------------------------------------------------------------------------------------------------------------------------------------------------------------------------------------------------------------------------------------------------------------------------------------------------------------------------------------------------------------------------------------------------------------------------------------------------------------------------------------------------------------------------------------------------------------------------------------------------------------------------------------------------------------------------------------------------------------------------------------------------------------------------------------------------------------------------------------------------------------------------------------------------------------------------------------------------------------------|-------------------------------------------------------------------------------------------------------------------------------------------------------------------------------------------------------------------------------------------------------------------------------------------------------------------------------------------------------------------------------------------------------------------------------------------------------------------------------------------------------------------------------------------------------------------------------------------------------------------------------------------------------------------------------------------------------------------------------------------------------------------------------------------------------------------------------------------------------------------------------------------------------------------------------------------------------------------------------------------------------------------------------------------------------------------------------------------------------------------------------------------------------------------------------------------------------------------------------------------------------------------------------------------------------------------------------------------------------------------------------------------------------------------------------------------------------------------------------------------------------------------------------------------------------------------------------------------------------------------------------------------------------------------------------------------------------------------------------------------------------------------------------------------------------------------------------------------------------------------------------------------------------------------------------------------------------------------------------------------------------------------------------------------------------------------------------------------------------------------------------|---------------------------------------------------------------------------------------------------------------------------------------------------------------------------------------------------------------------------------------------------------------------------------------------------------------------------------------------------------------------------------------------------------------------------------------------------------------------------------------------------------------------------------------------------------------------------------------------------------------------------------------------------------------------------------------------------------------------------------------------------------------------------------------------------------------------------------------------------------------------------------------------------------------------------------------------------------------------------------------------------------------------------------------------------------------------------------------------------------------------------------------------------------------------------------------------------------------------------------------------------------------------------------------------------------------------------|-------------------------------------------------------------------------------------------------------------------------------------------------------------------------------------------------------------------------------------------------------------------------------------------------------------------------------------------------------------------------------------------------------------------------------------------------------------------------------------------------------------------------------------------------------------------------------------------------------------------------------------------------------------------------------------------------------------------------------------------------------------------------------------------------------------------------------------------------------------------------------------------------------------------------------------------------------------------------------------------------------------------------------------------------------------------------------------------------------------------------------------------------------------------------------------------------------------------------------------------------------------------------------------------------------------------------------------------------------------------------------------------------------------------------------------------------------------------------------------------------------|--------------------------------------------------------------------------------------------------------------------------------------------------------------------------------------------------------------------------------------------------------------------------------------------------------------------------------------------------------------------------------------------------------------------------------------------------------------------------------------------------------------------------------------------------------------------------------------------------------------------------------------------------------------------------------------------------------------------------------------------------------------------------------------------------------------------------------------------------------------------------------------------------------------------------------------------------------------------------------------------------------------------------------------------------------------------------------------------------------------------------------------------------------------------------------------------------------------------------------------------------------------------------------------------------------------------------------------------------------------------------------------------------------------------------------------------------------------------------------------------------------------------------------------------------------------------------------------------------------------------------------------------------------------------------------------------------------------------------------------------------------------------------------------------------------------------------------------------------------------------------------------------------------------------------------------------------------------------------------------------------------------------------------------------------------------------------------------------------------------------------------|-----------------------------------------------------------------------------------------------------------------------------------------------------------------------------------------------------------------------------------------------------------------------------------------------------------------------------------------------------------------------------------------------------------------------------------------------------------------------------------------------------------------------------------------------------------------------------------------------------------------------------------------------------------------------------------------------------------------------------------------------------------------------------------------------------------------------------------------------------------------------------------------------------------------------------------------------------------|------------------------------------------------------------------------------------------------------------------------------------------------------------|
| 16-15-223-001-0000 | 4059 W GLADYS AVE | Owned by City - | RT-4 | 28 WEST GARFIELD PARK | Unverified | - |
| 16-14-106-006-0000 | 3927 W ADAMS ST | Owned by City - | RM-5 | 28 WEST GARFIELD PARK | Unverified | - |
| 16-15-205-028-0000 | 4240 W WILCOX ST | Owned by City - | RT-4 | 28 WEST GARFIELD PARK | Unverified | - |
| 16-15-208-029-0000 16-15-211-021-0000 | 4344 W ADAMS ST 4009 W WILCOX ST | Owned by City - | RT-4 RT-4 | 28 WEST GARFIELD PARK 28 WEST GARFIELD PARK | Unverified Unverified | |
| | | Owned by City - Owned by City - | RT-4 | | | |
| 16-13-331-007-0000 16-13-404-025-0000 | 1121 S MOZART ST 2742 W LEXINGTON ST | Owned by City - Owned by City - | RT-4 | 28 NORTH LAWNDALE 28 EAST GARFIELD PARK | Unverified Unverified | |
| 16-15-211-046-0000 | 4000 W ADAMS ST | Owned by City - | B3-2 | 28 WEST GARFIELD PARK | Unverified | |
| 16-15-214-026-0000 | 4148 W JACKSON BLVD | Owned by City - | RT-4 | 28 WEST GARFIELD PARK | Unverified | |
| 16-14-110-022-0000 | 3948 W VAN BUREN ST | Owned by City - | RM-5 | 28 WEST GARFIELD PARK | Unverified | |
| 16-13-400-018-0000 | 2716 W FLOURNOY ST | Owned by City - | RT-4 | 28 EAST GARFIELD PARK | Unverified | |
| 16-15-120-023-0000 | 323 S KILBOURN AVE | Owned by City - | RT-4 | 28 WEST GARFIELD PARK | Unverified | _ |
| 16-15-124-045-0000 | 356 S KOSTNER AVE | Owned by City - | RT-4 | 28 WEST GARFIELD PARK | Unverified | |
| 16-14-206-003-0000 | 3357 W MONROE ST | Owned by City - | RM-5 | 28 EAST GARFIELD PARK | Verified | 8/12/1969 - |
| 16-11-411-068-0000 | 3320 W LAKE ST | Owned by City - | M1-3 | 28 EAST GARFIELD PARK | Unverified | - |
| 16-11-410-035-0000 | 3426 W LAKE ST | Owned by City - | M1-3 | 28 EAST GARFIELD PARK | Unverified | - |
| 16-11-410-032-0000 | 3436 W LAKE ST | Owned by City - | M1-3 | 28 EAST GARFIELD PARK | Unverified | - |
| 16-11-410-013-0000 | 3431 W WALNUT ST | Owned by City - | RT-4 | 28 EAST GARFIELD PARK | Unverified | |
| 16-11-308-011-0000 | 3835 W MAYPOLE AVE | Owned by City - | RM-5 | 28 WEST GARFIELD PARK | Unverified | |
| 16-10-406-046-0000 | 4132 W LAKE ST | Owned by City - | PMD 9 | 28 WEST GARFIELD PARK | Verified | 1/25/1966 - |
| 16-13-307-023-0000 | 712 S CALIFORNIA AVE | Owned by City - | B3-2 | 28 EAST GARFIELD PARK | Verified | 1/14/1988 - |
| 16-11-409-023-0000 | 3536 W LAKE ST | Owned by City - | M1-3 | 28 EAST GARFIELD PARK | Verified | 12/7/1995 - |
| 16-11-411-077-0000 | 210 N KEDZIE AVE | Owned by City - | C1-3 | 28 EAST GARFIELD PARK | Unverified | |
| 16-11-411-056-0000 | 3356 W LAKE ST | Owned by City - | B3-3 | 28 EAST GARFIELD PARK | Unverified | |
| 16-11-411-074-0000 | 3256 W LAKE ST | Owned by City - | M1-3 | 28 EAST GARFIELD PARK | Verified | 11/16/1999 - |
| 16-11-411-060-0000 | 3348 W LAKE ST | Owned by City - | B3-3 | 28 EAST GARFIELD PARK | Unverified | - |
| 16-12-300-014-0000 16-11-400-016-0000 | 356 N KEDZIE AVE 344 N ST LOUIS AVE | Owned by City - | M1-2 RT-4 | 28 EAST GARFIELD PARK 28 EAST GARFIELD PARK | Unverified Unverified | |
| | | Owned by City - | | | | - |
| 16-11-402-005-0000 16-13-329-034-0000 | 3354 W CARROLL AVE 2916 W ROOSEVELT RD | Owned by City - Owned by City - | M1-2 C1-3 | 28 EAST GARFIELD PARK 28 NORTH LAWNDALE | Unverified Verified | 11/30/1999 - |
| 16-15-107-012-0000 | 4427 W MONROE ST | Owned by City - | RT-4 | 28 WEST GARFIELD PARK | Unverified | 11/30/1999 - |
| 16-10-424-014-0000 | 4115 W WASHINGTON BLVD | Owned by City - | RT-4 | 28 WEST GARFIELD PARK | Partially Verified | 2/18/1986 - |
| 16-11-310-019-0000 | 3815 W WEST END AVE | Owned by City - | RM-5 | 28 WEST GARFIELD PARK | Unverified | 2/10/1300 |
| 16-10-421-003-0000 | 129 N KARLOV AVE | Owned by City - | RT-4 | 28 WEST GARFIELD PARK | Unverified | |
| 16-11-308-015-0000 | 3825 W MAYPOLE AVE | Owned by City - | RM-5 | 28 WEST GARFIELD PARK | Partially Verified | 10/30/1980 - |
| 16-10-405-004-0000 | 4253 W CARROLL AVE | Owned by City - | RS-3 | 28 WEST GARFIELD PARK | Unverified | 10/30/1300 |
| 16-10-405-020-0000 | 4211 W CARROLL AVE | Owned by City - | RS-3 | 28 WEST GARFIELD PARK | Unverified | |
| 16-10-402-018-0000 | 4148 W CARROLL AVE | Owned by City - | RS-3 | 28 WEST GARFIELD PARK | Unverified | _ |
| 16-10-402-027-0000 | 4126 W CARROLL AVE | Owned by City - | RS-3 | 28 WEST GARFIELD PARK | Unverified | _ |
| 16-10-401-031-0000 | 4228 W CARROLL AVE | Owned by City - | RS-3 | 28 WEST GARFIELD PARK | Unverified | _ |
| 16-11-402-001-0000 | 353 N HOMAN AVE | Owned by City - | M1-2 | 28 EAST GARFIELD PARK | Unverified | _ |
| 17-18-320-041-0000 | 2138 W OGDEN AVE | Owned by City Y | PD 30 | 28 NEAR WEST SIDE | Partially Verified | |
| 17-18-320-040-0000 | 2136 W OGDEN AVE | Owned by City Y | PD 30 | 28 NEAR WEST SIDE | Partially Verified | |
| 17-18-309-070-0000 | 2131 W LEXINGTON ST | Owned by City Y | PD 30 | 28 NEAR WEST SIDE | Partially Verified | - |
| 17-18-309-067-0000 | 2133 W LEXINGTON ST | Owned by City Y | PD 30 | 28 NEAR WEST SIDE | Partially Verified | - |
| 16-24-207-037-0000 | 1359 S FAIRFIELD AVE | Owned by City - | PD 49 | 28 NORTH LAWNDALE | Unverified | - |
| 16-24-207-072-0000 | 1354 S WASHTENAW AVE | Owned by City - | PD 49 | 28 NORTH LAWNDALE | Unverified | - |
| 16-24-207-073-0000 | 1358 S WASHTENAW AVE | Owned by City - | PD 49 | 28 NORTH LAWNDALE | Unverified | |
| 17-18-320-068-0000 | 2132 W OGDEN AVE | Owned by City Y | PD 30 | 28 NEAR WEST SIDE | Partially Verified | - |
| 16-13-404-024-0000 | 2744 W LEXINGTON ST | Owned by City - | RT-4 | 28 EAST GARFIELD PARK | Verified | 11/27/1992 - |
| 16-09-315-026-0000 | 130 N LOTUS AVE | Owned by City - | RT-4 | | Unverified | |
| 10 05 515 020 0000 | 130 N LOTOS AVE | Owned by City | 101-4 | 28 AUSTIN | Uliverilleu | |
| 16-09-316-006-0000 | 149 N LOTUS AVE | Owned by City - | RS-3 | 28 AUSTIN 28 AUSTIN | Unverified | - |
| | | | | | | |
| 16-09-316-006-0000 | 149 N LOTUS AVE | Owned by City - | RS-3 | 28 AUSTIN | Unverified | |
| 16-09-316-006-0000 16-09-418-017-0000 | 149 N LOTUS AVE 166 N LA CROSSE AVE | Owned by City - Owned by City - | RS-3 RT-4 | 28 AUSTIN 28 AUSTIN | Unverified Unverified | |
| 16-09-316-006-0000 16-09-418-017-0000 16-10-103-040-0000 | 149 N LOTUS AVE 166 N LA CROSSE AVE 4604 W HURON ST | Owned by City - Owned by City - Owned by City - | RS-3 RT-4 M1-1 | 28 AUSTIN 28 AUSTIN 28 AUSTIN | Unverified Unverified Unverified | |
| 16-09-316-006-0000 16-09-418-017-0000 16-10-103-040-0000 16-10-326-040-0000 | 149 N LOTUS AVE 166 N LA CROSSE AVE 4604 W HURON ST 4502 W WASHINGTON BLVD 4645 W LAKE ST 4409 W LAKE ST | Owned by City - Owned by City - Owned by City - Owned by City - | RS-3 RT-4 M1-1 RT-4 | 28 AUSTIN 28 AUSTIN 28 AUSTIN 28 WEST GARFIELD PARK | Unverified Unverified Unverified Unverified Verified Unverified | 3/1/2000 |
| 16-09-316-006-0000 16-09-418-017-0000 16-10-103-040-0000 16-10-326-040-0000 16-10-311-008-0000 16-10-315-005-0000 | 149 N LOTUS AVE 166 N LA CROSSE AVE 4604 W HURON ST 4502 W WASHINGTON BLVD 4645 W LAKE ST 4409 W LAKE ST 4648 W MAYPOLE AVE | Owned by City - | RS-3 RT-4 M1-1 RT-4 PMD 9 PMD 9 M1-2 | 28 AUSTIN 28 AUSTIN 28 AUSTIN 28 WEST GARFIELD PARK 28 AUSTIN 28 WEST GARFIELD PARK 28 AUSTIN | Unverified Unverified Unverified Unverified Verified Unverified Unverified | - - |
| 16-09-316-006-0000 16-09-418-017-0000 16-10-103-040-0000 16-10-326-040-0000 16-10-311-008-0000 16-10-311-008-0000 16-10-315-005-0000 17-19-213-037-0000 | 149 N LOTUS AVE 166 N LA CROSSE AVE 4604 W HURON ST 4502 W WASHINGTON BLVD 4645 W LAKE ST 4409 W LAKE ST 4648 W MAYPOLE AVE 1816 W 14TH ST | Owned by City | RS-3 RT-4 M1-1 RT-4 PMD 9 PMD 9 M1-2 PD 30 | 28 AUSTIN 28 AUSTIN 28 AUSTIN 28 WEST GARFIELD PARK 28 AUSTIN 28 WEST GARFIELD PARK 28 AUSTIN 28 NEAR WEST SIDE | Unverified Unverified Unverified Unverified Verified Unverified Unverified Verified | 4/23/1968 - |
| 16-09-316-006-0000 16-09-418-017-0000 16-10-103-040-0000 16-10-326-040-0000 16-10-309-001-0000 16-10-311-008-0000 16-10-315-005-0000 17-19-213-037-0000 16-15-215-031-0000 | 149 N LOTUS AVE 166 N LA CROSSE AVE 4604 W HURON ST 4502 W WASHINGTON BLVD 4645 W LAKE ST 4648 W LAKE ST 4648 W MAYPOLE AVE 1816 W 14TH ST 4040 W JACKSON BLVD | Owned by City - | RS-3 RT-4 M1-1 RT-4 PMD 9 PMD 9 M1-2 PD 30 RT-4 | 28 AUSTIN 28 AUSTIN 28 AUSTIN 28 WEST GARFIELD PARK 28 AUSTIN 28 WEST GARFIELD PARK 28 AUSTIN 28 NEAR WEST SIDE 28 WEST GARFIELD PARK | Unverified Unverified Unverified Unverified Verified Unverified Unverified Verified Verified Verified | - - - 4/23/1968 - 8/16/1999 - |
| 16-09-316-006-0000 16-09-418-017-0000 16-10-103-040-0000 16-10-326-040-0000 16-10-309-001-0000 16-10-315-005-0000 17-19-213-037-0000 16-15-215-031-0000 16-13-313-005-0000 | 149 N LOTUS AVE 166 N LA CROSSE AVE 4604 W HURON ST 4502 W WASHINGTON BLVD 4645 W LAKE ST 46409 W LAKE ST 4648 W MAYPOLE AVE 1816 W 14TH ST 4040 W JACKSON BLVD 3049 W POLK ST | Owned by City | RS-3 RT-4 M1-1 RT-4 PMD 9 PMD 9 M1-2 PD 30 RT-4 RT-4 | 28 AUSTIN 28 AUSTIN 28 AUSTIN 28 WEST GARFIELD PARK 28 AUSTIN 28 WEST GARFIELD PARK 28 AUSTIN 28 NEAR WEST GARFIELD PARK 28 WEST GARFIELD PARK 28 WEST GARFIELD PARK 28 EAST GARFIELD PARK | Unverified Unverified Unverified Unverified Verified Unverified Unverified Verified Verified Verified Verified | - - 4/23/1968 - 8/16/1999 - 2/26/1991 - |
| 16-09-316-006-0000 16-09-418-017-0000 16-10-103-040-0000 16-10-326-040-0000 16-10-311-008-0000 16-10-311-008-0000 17-19-213-037-0000 16-15-215-031-0000 16-13-313-305-0000 16-10-403-018-0000 | 149 N LOTUS AVE 166 N LA CROSSE AVE 4604 W HURON ST 4502 W WASHINGTON BLVD 4645 W LAKE ST 4409 W LAKE ST 4648 W MAYPOLE AVE 1816 W 14TH ST 4040 W JACKSON BLVD 3049 W POLK ST 4052 W CARROLL AVE | Owned by City | RS-3 RT-4 M1-1 RT-4 PMD 9 PMD 9 M1-2 PD 30 RT-4 RT-4 RS-3 | 28 AUSTIN 28 AUSTIN 28 AUSTIN 28 WEST GARFIELD PARK 28 AUSTIN 28 WEST GARFIELD PARK 28 AUSTIN 28 NEAR WEST SIDE 28 WEST GARFIELD PARK 28 EAST GARFIELD PARK 28 EAST GARFIELD PARK 28 WEST GARFIELD PARK 28 WEST GARFIELD PARK | Unverified Unverified Unverified Unverified Verified Unverified Unverified Verified Verified Verified Verified Verified Verified | - 4/23/1968 - 8/16/1999 - 2/26/1991 - 10/30/1980 - |
| 16-09-316-006-0000 16-09-418-017-0000 16-10-103-040-0000 16-10-326-040-0000 16-10-309-001-0000 16-10-311-008-0000 16-10-315-005-0000 17-19-213-037-0000 16-13-313-005-0000 16-13-313-005-0000 16-10-403-018-0000 16-15-203-033-0000 | 149 N LOTUS AVE 166 N LA CROSSE AVE 4604 W HURON ST 4502 W WASHINGTON BLVD 4645 W LAKE ST 4648 W LAKE ST 4648 W MAYPOLE AVE 1816 W 14TH ST 4040 W JACKSON BLVD 3049 W POLK ST 4052 W CARROLL AVE 4012 W MONROE ST | Owned by City - | RS-3 RT-4 M1-1 RT-4 PMD 9 M1-2 PD 30 RT-4 RT-4 RS-3 RT-4 | 28 AUSTIN 28 AUSTIN 28 AUSTIN 28 WEST GARFIELD PARK 28 AUSTIN 28 WEST GARFIELD PARK 28 AUSTIN 28 NEAR WEST SIDE 28 WEST GARFIELD PARK 28 EAST GARFIELD PARK 28 WEST GARFIELD PARK 28 WEST GARFIELD PARK 28 WEST GARFIELD PARK | Unverified Unverified Unverified Unverified Verified Unverified Unverified Verified Verified Verified Verified Verified Verified | 4/23/1968 - 8/16/1999 - 2/26/1991 - 10/30/1980 - 7/10/1980 - |
| 16-09-316-006-0000 16-09-418-017-0000 16-10-9418-017-0000 16-10-326-040-0000 16-10-309-001-0000 16-10-315-005-0000 17-19-213-037-0000 16-13-313-005-0000 16-13-313-005-0000 16-15-215-031-0000 16-15-225-031-0000 16-15-225-031-0000 16-15-2220-018-0000 | 149 N LOTUS AVE 166 N LA CROSSE AVE 4604 W HURON ST 4502 W WASHINGTON BLVD 4645 W LAKE ST 46409 W LAKE ST 4648 W MAYPOLE AVE 1816 W 14TH ST 4040 W JACKSON BLVD 3049 W POLK ST 4052 W CARROLL AVE 4012 W MONROE ST 4311 W GLADYS AVE | Owned by City | RS-3 RT-4 M1-1 RT-4 PMD 9 PMD 9 M1-2 PD 30 RT-4 RT-4 RS-3 RT-4 | 28 AUSTIN 28 AUSTIN 28 AUSTIN 28 WEST GARFIELD PARK 28 AUSTIN 28 WEST GARFIELD PARK 28 AUSTIN 28 WEST GARFIELD PARK 28 AUSTIN 28 NEAR WEST GARFIELD PARK 28 WEST GARFIELD PARK | Unverified Unverified Unverified Unverified Verified Unverified Unverified Verified Verified Verified Verified Verified Verified Verified Verified Verified | - 4/23/1968 - 8/16/1999 - 2/26/1991 - 10/30/1980 - |
| 16-09-316-006-0000 16-09-418-017-0000 16-10-9418-017-0000 16-10-326-040-0000 16-10-309-001-0000 16-10-311-008-0000 16-10-315-005-0000 17-19-213-037-0000 16-15-215-031-0000 16-13-313-005-0000 16-15-203-033-0000 16-15-203-038-0000 17-17-113-051-0000 | 149 N LOTUS AVE 166 N LA CROSSE AVE 4604 W HURON ST 4502 W WASHINGTON BLVD 4645 W LAKE ST 4409 W LAKE ST 4409 W LAKE ST 4648 W MAYPOLE AVE 1816 W 14TH ST 4040 W JACKSON BLVD 3049 W POLK ST 4052 W CARROLL AVE 4012 W MONROE ST 4311 W GLADYS AVE 1251 W ADAMS ST | Owned by City | RS-3 RT-4 M1-1 RT-4 PMD 9 PMD 9 M1-2 PD 30 RT-4 RT-4 RS-3 RT-4 RT-4 M1-3 | 28 AUSTIN 28 AUSTIN 28 AUSTIN 28 WEST GARFIELD PARK 28 AUSTIN 28 WEST GARFIELD PARK 28 AUSTIN 28 NEAR WEST SIDE 28 WEST GARFIELD PARK 28 EAST GARFIELD PARK 28 WEST GARFIELD PARK 28 NEAR WEST SIDE | Unverified Unverified Unverified Unverified Verified Unverified Unverified Verified Verified Verified Verified Verified Verified Verified Unverified Verified Verified Unverified Unverified | 4/23/1968 - 8/16/1999 - 2/26/1991 - 10/30/1980 - 7/10/1980 - |
| 16-09-316-006-0000 16-09-418-017-0000 16-10-103-040-0000 16-10-326-040-0000 16-10-309-001-0000 16-10-311-008-0000 16-10-315-005-0000 17-19-213-037-0000 16-13-313-005-0000 16-13-313-005-0000 16-15-220-018-0000 16-15-220-018-0000 17-17-13-28-050-0000 17-17-328-050-0000 | 149 N LOTUS AVE 166 N LA CROSSE AVE 4604 W HURON ST 4502 W WASHINGTON BLVD 4645 W LAKE ST 4648 W LAKE ST 4648 W MAYPOLE AVE 1816 W 14TH ST 4040 W JACKSON BLVD 3049 W POLK ST 4052 W CARROLL AVE 4012 W MONROE ST 4311 W GLADYS AVE 1251 W ADAMS ST 1411 W FILLMORE ST | Owned by City | RS-3 RT-4 M1-1 RT-4 PMD 9 PMD 9 M1-2 PD 30 RT-4 RT-4 RS-3 RT-4 RT-4 RT-4 | 28 AUSTIN 28 AUSTIN 28 AUSTIN 28 WEST GARFIELD PARK 28 AUSTIN 28 WEST GARFIELD PARK 28 AUSTIN 28 NEAR WEST SIDE 28 WEST GARFIELD PARK 28 EAST GARFIELD PARK 28 WEST GARFIELD PARK 28 NEAR WEST SIDE 28 NEAR WEST SIDE | Unverified Unverified Unverified Unverified Verified Unverified Verified Unverified Unverified | 4/23/1968 - 8/16/1999 - 2/26/1991 - 10/30/1980 - 7/10/1980 - |
| 16-09-316-006-0000 16-09-418-017-0000 16-10-103-040-0000 16-10-326-040-0000 16-10-399-001-0000 16-10-315-005-0000 17-19-213-037-0000 16-13-313-005-0000 16-13-313-005-0000 16-13-313-005-0000 16-15-220-018-0000 17-17-173-88-05-0000 17-17-173-88-05-0000 17-18-312-067-0000 | 149 N LOTUS AVE 166 N LA CROSSE AVE 4604 W HURON ST 4502 W WASHINGTON BLVD 46458 W LAKE ST 4648 W MAYPOLE AVE 181 EW 14TH ST 4040 W LAKESON BLVD 3049 W POLK ST 4052 W CARROLL AVE 4012 W MONROE ST 4311 W GLADYS AVE 1251 W ADAMS ST 1411 W FILLMORE ST 2126 W POLK ST | Owned by City | RS-3 RT-4 M1-1 RT-4 PMD 9 PMD 9 PM1-2 PD 30 RT-4 RT-4 RS-3 RT-4 RT-4 M1-3 RT-4 | 28 AUSTIN 28 AUSTIN 28 AUSTIN 28 WEST GARFIELD PARK 28 AUSTIN 28 WEST GARFIELD PARK 28 AUSTIN 28 WEST GARFIELD PARK 28 AUSTIN 28 NEAR WEST SIDE 28 WEST GARFIELD PARK 28 EAST GARFIELD PARK 28 WEST GARFIELD PARK 28 NEAR WEST SIDE 28 NEAR WEST SIDE 28 NEAR WEST SIDE | Unverified Unverified Unverified Unverified Verified Unverified Unverified Verified Verified Verified Verified Verified Verified Verified Unverified Unverified Unverified Unverified Unverified | 4/23/1968 - 8/16/1999 - 2/26/1991 - 10/30/1980 - 7/10/1980 - |
| 16-09-316-006-0000 16-09-418-017-0000 16-10-9418-017-0000 16-10-326-040-0000 16-10-309-001-0000 16-10-311-008-0000 16-10-315-005-0000 17-19-213-037-0000 16-15-215-031-0000 16-13-313-005-0000 16-15-203-033-0000 16-15-203-033-0000 16-17-17-132-0000 17-17-132-00000 17-17-132-00000 17-17-328-050-0000 17-18-311-008-0000 16-13-311-008-0000 | 149 N LOTUS AVE 166 N LA CROSSE AVE 4604 W HURON ST 4502 W WASHINGTON BLVD 4645 W LAKE ST 4409 W LAKE ST 4409 W LAKE ST 4040 W JACKSON BLVD 3049 W POLK ST 4052 W CARROLL AVE 4012 W MONROE ST 4311 W GLADYS AVE 1251 W ADAMS ST 1411 W FILLMORE ST 1216 W POLK ST 226 W POLK ST | Owned by City | RS-3 RT-4 M1-1 RT-4 PMD 9 PMD 9 M1-2 PD 30 RT-4 RS-3 RT-4 M1-3 RT-4 M1-3 RT-4 | 28 AUSTIN 28 AUSTIN 28 AUSTIN 28 WEST GARFIELD PARK 28 AUSTIN 28 WEST GARFIELD PARK 28 AUSTIN 28 WEST GARFIELD PARK 28 AUSTIN 28 NEAR WEST SIDE 28 WEST GARFIELD PARK 28 NEAR WEST SIDE 28 NEAR WEST SIDE 28 NEAR WEST SIDE 28 REAT WEST SIDE 28 EAST GARFIELD PARK | Unverified Unverified Unverified Unverified Verified Unverified Verified Verified Verified Verified Verified Verified Verified Verified Unverified Unverified Unverified Unverified Unverified Unverified Unverified | 4/23/1968 - 8/16/1999 - 2/26/1991 - 10/30/1980 - 7/10/1980 - |
| 16-09-316-006-0000 16-09-418-017-0000 16-10-103-040-0000 16-10-309-001-0000 16-10-319-001-0000 16-10-315-005-0000 17-19-213-037-0000 16-13-313-005-0000 16-13-313-005-0000 16-15-220-018-0000 16-15-220-018-0000 17-17-318-050-0000 17-18-312-067-0000 17-18-311-008-0000 16-13-311-008-0000 16-13-311-008-0000 | 149 N LOTUS AVE 166 N LA CROSSE AVE 4604 W HURON ST 4502 W WASHINGTON BLVD 4658 W LAKE ST 4648 W LAKE ST 4648 W MAYPOLE AVE 1816 W 14TH ST 4040 W JACKSON BLVD 3049 W POLK ST 4052 W CARROLL AVE 4012 W MONROE ST 4311 W GLADYS AVE 1251 W ADAMS ST 1411 W FILLMORE ST 1216 W POLK ST 3133 W MONROE ST | Owned by City | RS-3 RT-4 M1-1 RT-4 PMD 9 PMD 9 PMD 9 PD 30 RT-4 RT-4 RS-3 RT-4 RT-4 RT-4 PD 30 RT-4 | 28 AUSTIN 28 AUSTIN 28 AUSTIN 28 WEST GARFIELD PARK 28 AUSTIN 28 WEST GARFIELD PARK 28 AUSTIN 28 NEST GARFIELD PARK 28 EAST GARFIELD PARK 28 WEST GARFIELD PARK 28 WEST GARFIELD PARK 28 WEST GARFIELD PARK 28 WEST GARFIELD PARK 28 NEAR WEST SIDE 28 NEAR WEST SIDE 28 NEAR WEST SIDE 28 EAST GARFIELD PARK | Unverified Unverified Unverified Unverified Verified Unverified Verified Verified Verified Verified Verified Verified Verified Verified Unverified Unverified Unverified Unverified Unverified Unverified Unverified Unverified Unverified | 4/23/1968 - 8/16/1999 - 2/26/1991 - 10/30/1980 - 7/10/1980 - 8/20/1975 - |
| 16-09-316-006-0000 16-09-418-017-0000 16-10-9418-017-0000 16-10-326-040-0000 16-10-326-040-0000 16-10-315-005-0000 17-19-213-037-0000 16-13-313-005-0000 16-13-313-005-0000 16-13-313-005-0000 16-15-220-018-0000 17-17-113-051-0000 17-17-13-38-050-0000 17-18-312-067-0000 16-13-311-008-0000 16-13-311-008-0000 16-13-311-008-0000 16-13-311-008-0000 16-13-311-008-0000 17-19-213-012-0000 | 149 N LOTUS AVE 166 N LA CROSSE AVE 4604 W HURON ST 4502 W WASHINGTON BLVD 46458 W LAKE ST 4409 W LAKE ST 4648 W MAYPOLE AVE 181 EW 14TH ST 4040 W JACKSON BLVD 3049 W POLK ST 4052 W CARROLL AVE 4012 W MONROE ST 4311 W GLADYS AVE 1251 W ADAMS ST 1411 W FILLIMORE ST 2126 W POLK ST 2841 W LEXINGTON ST 3103 W MONROE ST 1827 W HASTINGS ST | Owned by City | RS-3 RT-4 M1-1 RT-4 PMD 9 PMD 9 M1-2 PD 30 RT-4 RS-3 RT-4 RT-4 RT-4 RT-4 RT-4 RT-4 RT-4 PD 30 RT-4 RT-4 RT-4 | 28 AUSTIN 28 AUSTIN 28 AUSTIN 28 WEST GARFIELD PARK 28 AUSTIN 28 WEST GARFIELD PARK 28 AUSTIN 28 WEST GARFIELD PARK 28 AUSTIN 28 NEAR WEST SIDE 28 WEST GARFIELD PARK 28 NEAR WEST SIDE 28 NEAR WEST SIDE 28 NEAR WEST SIDE 28 REAT WEST SIDE 28 EAST GARFIELD PARK | Unverified Unverified Unverified Unverified Verified Unverified Unverified Verified Verified Verified Verified Verified Verified Verified Unverified Unverified Unverified Unverified Unverified Unverified Unverified Unverified Verified Verified | 4/23/1968 - 8/16/1999 - 2/26/1991 - 10/30/1980 - 7/10/1980 - 8/20/1975 |
| 16-09-316-006-0000 16-09-418-017-0000 16-10-9418-017-0000 16-10-326-040-0000 16-10-326-040-0000 16-10-319-001-0000 16-10-315-005-0000 17-19-213-037-0000 16-15-215-031-0000 16-13-313-005-0000 16-15-203-033-0000 16-15-203-033-0000 16-15-200-018-0000 17-17-1328-050-0000 17-17-328-050-0000 17-18-312-067-0000 16-13-311-008-0000 16-13-311-008-0000 16-13-311-008-0000 16-13-311-008-0000 16-13-3107-031-00000 17-19-213-012-00000 16-13-330-025-00000 | 149 N LOTUS AVE 166 N LA CROSSE AVE 4604 W HARON ST 4502 W WASHINGTON BLVD 4645 W LAKE ST 4409 W LAKE ST 4409 W LAKE ST 4409 W LAKE ST 4040 W JACKSON BLVD 3049 W POLK ST 4052 W CARROLL AVE 4012 W MONROE ST 4311 W GLADYS AVE 1251 W ADAMS ST 1411 W FILLMORE ST 1216 W POLK ST 2841 W LEXINGTON ST 3103 W MONROE ST 1827 W HASTINGS ST 1827 W HASTINGS ST 2844 W ROOSEVELT RD | Owned by City | RS-3 RT-4 M1-1 RT-4 PMD 9 PMD 9 PMD 9 PM1-2 PD 30 RT-4 RS-3 RT-4 M1-3 RT-4 PD 30 RT-4 RM-5 PD 50 RT-4 | 28 AUSTIN 28 AUSTIN 28 AUSTIN 28 WEST GARFIELD PARK 28 AUSTIN 28 WEST GARFIELD PARK 28 AUSTIN 28 NEAR WEST SIDE 28 WEST GARFIELD PARK 28 EAST GARFIELD PARK 28 WEST GARFIELD PARK 28 WEST GARFIELD PARK 28 WEST GARFIELD PARK 28 WEST GARFIELD PARK 28 NEAR WEST SIDE 28 NEAR WEST SIDE 28 NEAR WEST SIDE 28 EAST GARFIELD PARK 28 EAST GARFIELD PARK 28 EAST GARFIELD PARK 28 NEAR WEST SIDE 28 NORTH LAWNDALE | Unverified Unverified Unverified Unverified Verified Unverified Verified Verified Verified Verified Verified Verified Verified Verified Unverified Unverified Unverified Unverified Unverified Unverified Unverified Verified Verified Verified | 4/23/1968 - 8/16/1999 - 2/26/1991 - 10/30/1980 - 7/10/1980 - 8/20/1975 - |
| 16-09-316-006-0000 16-09-418-017-0000 16-10-9418-017-0000 16-10-326-040-0000 16-10-326-040-0000 16-10-315-005-0000 17-19-213-037-0000 16-13-313-005-0000 16-13-313-005-0000 16-13-313-005-0000 16-15-220-018-0000 17-17-113-051-0000 17-17-13-38-050-0000 17-18-312-067-0000 16-13-311-008-0000 16-13-311-008-0000 16-13-311-008-0000 16-13-311-008-0000 16-13-311-008-0000 17-19-213-012-0000 | 149 N LOTUS AVE 166 N LA CROSSE AVE 4604 W HURON ST 4502 W WASHINGTON BLVD 46458 W LAKE ST 4409 W LAKE ST 4648 W MAYPOLE AVE 181 EW 14TH ST 4040 W JACKSON BLVD 3049 W POLK ST 4052 W CARROLL AVE 4012 W MONROE ST 4311 W GLADYS AVE 1251 W ADAMS ST 1411 W FILLIMORE ST 2126 W POLK ST 2841 W LEXINGTON ST 3103 W MONROE ST 1827 W HASTINGS ST | Owned by City | RS-3 RT-4 M1-1 RT-4 PMD 9 PMD 9 M1-2 PD 30 RT-4 RS-3 RT-4 RT-4 RT-4 RT-4 RT-4 RT-4 RT-4 PD 30 RT-4 RT-4 RT-4 | 28 AUSTIN 28 AUSTIN 28 AUSTIN 28 WEST GARFIELD PARK 28 AUSTIN 28 WEST GARFIELD PARK 28 AUSTIN 28 WEST GARFIELD PARK 28 AUSTIN 28 NEAR WEST SIDE 28 WEST GARFIELD PARK 28 NEAR WEST SIDE 28 NEAR WEST SIDE 28 NEAR WEST SIDE 28 EAST GARFIELD PARK | Unverified Unverified Unverified Unverified Verified Unverified Unverified Verified Verified Verified Verified Verified Verified Verified Unverified Unverified Unverified Unverified Unverified Unverified Unverified Unverified Verified Verified | 4/23/1968 - 8/16/1999 - 2/26/1991 - 10/30/1980 - 7/10/1980 - 8/20/1975 |
| 16-09-316-006-0000 16-09-418-017-0000 16-10-103-040-0000 16-10-326-040-0000 16-10-309-001-0000 16-10-311-008-0000 16-10-315-005-0000 17-19-213-037-0000 16-13-313-005-0000 16-13-313-005-0000 16-15-220-018-0000 17-17-328-050-0000 17-18-312-067-0000 17-18-311-008-0000 17-19-213-012-0000 16-13-310-0000 17-13-311-008-0000 17-19-213-012-0000 16-13-310-025-00000 16-13-310-025-00000 16-13-310-025-00000 16-13-101-026-00000 | 149 N LOTUS AVE 166 N LA CROSSE AVE 4604 W HURON ST 4502 W WASHINGTON BLVD 4658 W LAKE ST 4648 W MAKE ST 4648 W MAYPOLE AVE 1816 W 14TH ST 4040 W JACKSON BLVD 3049 W POLK ST 4052 W CARROLL AVE 4012 W MONROE ST 4311 W GLADYS AVE 1251 W ADAMS ST 1411 W FILLMORE ST 1216 W POLK ST 3103 W MONROE ST 1827 W HASTINGS ST 1827 W HASTINGS ST 2844 W ROOSEVELT RD 22 S WHIPPLE ST | Owned by City | RS-3 RT-4 M1-1 RT-4 PMD 9 M1-2 PD 30 RT-4 RT-4 RT-4 RT-4 PD 30 RT-4 PD 30 RT-4 PD 30 RT-4 PD 30 RT-4 | 28 AUSTIN 28 AUSTIN 28 AUSTIN 28 WEST GARFIELD PARK 28 AUSTIN 28 WEST GARFIELD PARK 28 AUSTIN 28 WEST GARFIELD PARK 28 AUSTIN 28 NEAR WEST SIDE 28 WEST GARFIELD PARK 28 WEST GARFIELD PARK 28 WEST GARFIELD PARK 28 WEST GARFIELD PARK 28 NEAR WEST SIDE 28 NEAR WEST SIDE 28 NEAR WEST SIDE 28 EAST GARFIELD PARK 28 EAST GARFIELD PARK 28 EAST GARFIELD PARK 28 EAST GARFIELD PARK 28 NEAR WEST SIDE 28 NORTH LAWNDALE 28 EAST GARFIELD PARK | Unverified Unverified Unverified Unverified Verified Unverified Verified Verified Verified Verified Verified Verified Verified Verified Unverified Unverified Unverified Unverified Unverified Unverified Unverified Unverified Unverified Verified Verified Verified Verified Verified | 4/23/1968 - 8/16/1999 - 2/26/1991 - 10/30/1980 - 7/10/1980 - 8/20/1975 |
| 16-09-316-006-0000 16-09-418-017-0000 16-10-9418-017-0000 16-10-326-040-0000 16-10-326-040-0000 16-10-309-001-0000 16-10-315-005-0000 17-19-213-037-0000 16-13-313-005-0000 16-13-313-005-0000 16-13-313-005-0000 16-15-220-018-0000 17-17-113-051-0000 17-17-138-050-0000 17-18-312-067-0000 16-13-311-008-0000 16-13-311-008-0000 16-13-311-008-0000 16-13-310-0000 16-13-101-026-0000 16-13-101-026-0000 16-13-101-026-0000 16-13-101-026-0000 | 149 N LOTUS AVE 166 N LA CROSSE AVE 4604 W HURON ST 4502 W WASHINGTON BLVD 46458 W LAKE ST 4648 W MAYPOLE AVE 1816 W 14TH ST 4040 W LAKE ST 4052 W CARROLL AVE 4012 W MONROE ST 4311 W GLADYS AVE 1251 W ADAMS ST 1411 W FILLMORE ST 2126 W POLK ST 2841 W LEXINGTON ST 3103 W MONROE ST 1827 W HASTINGS ST 2844 W W COSSEVELT RD 22 S WHIPPLE ST 3007 W MADISON ST | Owned by City | RS-3 RT-4 M1-1 RT-4 PMD 9 PMD 9 PM1-2 PD 30 RT-4 RS-3 RT-4 M1-3 RT-4 M1-3 RT-4 RM-5 PD 30 RT-4 RM-5 RT-4 RM-5 RT-4 RM-5 RT-4 RM-5 RT-4 RM-5 RT-4 RM-5 RT-4 RM-1 RT-4 RM-1 RT-4 RM-1 RT-4 RM-1 RT-4 RM-1 RT-4 RM-1 RT-4 RM-1 RT-4 RM-1 RT-4 RM-1 RT-4 RM-1 RT-4 RM-1 RT-4 RM-1 RT-4 RM-1 RT-4 RT-4 RT-4 RT-4 RT-4 RT-4 RT-4 RT-4 | 28 AUSTIN 28 AUSTIN 28 AUSTIN 28 WEST GARFIELD PARK 28 AUSTIN 28 WEST GARFIELD PARK 28 AUSTIN 28 WEST GARFIELD PARK 28 AUSTIN 28 NEAR WEST SIDE 28 WEST GARFIELD PARK 28 EAST GARFIELD PARK 28 WEST GARFIELD PARK 28 WEST GARFIELD PARK 28 WEST GARFIELD PARK 28 NEAR WEST SIDE 28 NEAR WEST SIDE 28 NEAR WEST SIDE 28 EAST GARFIELD PARK 28 EAST GARFIELD PARK 28 EAST GARFIELD PARK 28 NEAR WEST SIDE 28 NORTH LAWNDALE 28 EAST GARFIELD PARK | Unverified Unverified Unverified Unverified Verified Unverified Verified Verified Verified Verified Verified Verified Verified Verified Unverified Unverified Unverified Unverified Unverified Unverified Verified Verified Unverified Verified Unverified Unverified | 4/23/1968 - 8/16/1999 - 2/26/1991 - 10/30/1980 - 7/10/1980 - 8/20/1975 |
| 16-09-316-006-0000 16-09-418-017-0000 16-10-103-040-0000 16-10-326-040-0000 16-10-309-001-0000 16-10-315-005-0000 16-10-315-005-0000 16-13-313-005-0000 16-13-313-005-0000 16-15-203-033-0000 16-15-203-033-0000 16-15-200-0000 17-18-312-067-0000 17-18-312-067-0000 16-13-3107-0000 17-19-213-012-0000 16-13-101-0000 17-19-213-012-0000 16-13-101-0000 16-13-101-0000 16-13-101-00000 16-13-101-00000 16-13-101-0000000 16-13-101-005-00000 16-13-101-005-00000 16-13-101-005-00000 | 149 N LOTUS AVE 166 N LA CROSSE AVE 4604 W HURON ST 4502 W WASHINGTON BLVD 4645 W LAKE ST 4648 W MAYPOLE AVE 1816 W 14TH ST 4004 W JACKSON BLVD 3049 W POLK ST 4052 W CARROLL AVE 4012 W MONROE ST 4311 W GLADYS AVE 1251 W ADAMS ST 1411 W FILLMORE ST 1216 W POLK ST 1216 W POLK ST 13103 W MONROE ST 13103 W MONROE ST 1327 W HASTINGS ST 2844 W LEXINGTON ST 3103 W MONROE ST 2844 W ROOSEVELT RD 22 S WHIPPLE ST 3007 W MADISON ST 2843 W HADSINGS NT 2843 W FLOURINGY ST | Owned by City | RS-3 RT-4 M1-1 RT-4 PMD 9 M1-2 PD 30 RT-4 RT-4 RT-4 RT-4 RT-4 PD 30 RT-4 RM-5 PD 30 RT-4 RM-5 RT-4 RM-5 RT-4 RM-5 RT-4 RT-4 RM-5 RT-4 RT-4 RM-5 RT-4 RT-4 RT-4 RT-4 RT-4 RT-4 RT-4 RT-4 | 28 AUSTIN 28 AUSTIN 28 AUSTIN 28 WEST GARFIELD PARK 28 AUSTIN 28 WEST GARFIELD PARK 28 AUSTIN 28 NEST GARFIELD PARK 28 AUSTIN 28 NEAR WEST SIDE 28 WEST GARFIELD PARK 28 WEST GARFIELD PARK 28 WEST GARFIELD PARK 28 WEST GARFIELD PARK 28 NEAR WEST SIDE 28 NORTH LAWNDOALE 28 EAST GARFIELD PARK | Unverified Unverified Unverified Unverified Unverified Verified Unverified Verified Verified Verified Verified Verified Verified Unverified | 4/23/1968 - 8/16/1999 - 2/26/1991 - 10/30/1980 - 7/10/1980 - 8/20/1975 |
| 16-09-316-006-0000 16-09-418-017-0000 16-10-103-040-0000 16-10-326-040-0000 16-10-326-040-0000 16-10-319-010-0000 16-10-315-005-0000 17-19-213-037-0000 16-13-313-005-0000 16-13-313-005-0000 16-15-220-018-0000 17-17-113-051-0000 17-17-13-051-0000 17-18-312-067-0000 16-13-311-008-0000 17-19-213-012-0000 16-13-310-026-0000 16-13-310-026-0000 16-13-310-026-0000 16-13-307-007-0000 16-13-307-007-0000 16-13-307-007-0000 16-13-307-007-0000 16-13-307-007-0000 | 149 N LOTUS AVE 166 N LA CROSSE AVE 4604 W HURON ST 4502 W WASHINGTON BLVD 4658 W LAKE ST 4409 W LAKE ST 4409 W LAKE ST 4409 W JAKE ST 4010 W JACKSON BLVD 3049 W POLK ST 4052 W CARROLL AVE 4012 W MONROE ST 4311 W GLADYS AVE 1251 W ADAMS ST 1411 W FILLMORE ST 1215 W POLK ST 13133 W MONROE ST 1827 W HASTINGS ST 2844 W LEXINGTON ST 3103 W MONROE ST 1827 W HASTINGS ST 2844 W ROOSEVELT RD 22 S WHIPPLE ST 3007 W MADISON ST 2843 W FLOURNOY ST 3426 W MONROE ST | Owned by City | RS-3 RT-4 M1-1 RT-4 PMD 9 M1-2 PD 30 RT-4 RT-4 RT-4 RT-4 PD 30 RT-4 PD 30 RT-4 PD 30 RT-4 PD 30 RT-4 RM-5 PD 30 RT-4 RM-5 RT-4 RM-5 RT-4 RM-5 RT-4 RM-5 RT-4 RM-5 RT-4 RM-5 RT-4 RM-5 RT-4 RM-5 RT-4 RM-5 RT-4 RM-5 RT-4 RM-5 RT-4 RM-5 RT-4 RM-5 RT-4 RM-5 RT-4 RM-5 RT-4 RM-5 RT-4 RM-5 RT-4 RM-5 RT-4 RM-5 RT-4 RM-5 RT-4 RM-5 RT-4 RM-5 RT-4 RM-5 RT-4 RM-5 RT-4 RM-5 RT-4 RM-5 RT-4 RM-5 RT-4 RM-5 RT-4 RM-5 RT-4 RM-5 RT-4 RM-5 RT-4 RM-5 RT-4 RM-5 RT-4 RM-5 RT-4 RM-5 RT-4 RM-5 RT-4 RM-5 RT-4 RM-5 RT-4 RM-5 RT-4 RM-5 RT-4 RM-5 RT-4 RM-5 RT-4 RM-5 RT-4 RM-5 RT-4 RM-5 RT-4 RM-5 RT-4 RM-5 RT-4 RM-5 RT-4 RM-5 RT-4 RM-5 RT-4 RM-5 RT-4 RM-5 RT-4 RM-5 RT-4 RM-5 RT-4 RM-5 RT-4 RT-4 RT-4 RT-4 RT-4 RT-4 RT-4 RT-4 | 28 AUSTIN 28 AUSTIN 28 AUSTIN 28 WEST GARFIELD PARK 28 AUSTIN 28 WEST GARFIELD PARK 28 AUSTIN 28 WEST GARFIELD PARK 28 AUSTIN 28 NEAR WEST SIDE 28 WEST GARFIELD PARK 28 WEST GARFIELD PARK 28 WEST GARFIELD PARK 28 WEST GARFIELD PARK 28 NEAR WEST SIDE 28 NEAR WEST SIDE 28 NEAR WEST SIDE 28 EAST GARFIELD PARK 28 EAST GARFIELD PARK 28 NEAR WEST SIDE 28 NEAR WEST SIDE 28 SEAST GARFIELD PARK 28 EAST GARFIELD PARK | Unverified Unverified Unverified Unverified Verified Unverified Verified Verified Verified Verified Verified Verified Verified Verified Unverified Unverified Unverified Unverified Unverified Unverified Unverified Unverified Unverified Verified Verified Verified Verified Unverified Unverified Unverified Unverified Unverified Unverified Unverified Unverified Unverified | 4/23/1968 - 8/16/1999 - 2/26/1991 - 10/30/1980 - 7/10/1980 - 8/20/1975 |
| 16-09-316-006-0000 16-09-418-017-0000 16-10-303-040-0000 16-10-326-040-0000 16-10-399-001-0000 16-10-315-005-0000 17-19-213-037-0000 16-13-313-005-0000 16-13-313-005-0000 16-13-313-005-0000 16-15-220-018-0000 17-17-113-051-0000 17-17-138-050-0000 17-18-312-067-0000 16-13-311-008-0000 16-13-311-008-0000 16-13-311-008-0000 16-13-311-008-0000 16-13-311-008-0000 16-13-311-008-0000 16-13-311-008-0000 16-13-311-008-0000 16-13-311-008-0000 16-13-311-008-0000 16-13-101-008-0000 16-13-101-008-0000 16-13-101-008-0000 16-13-101-008-0000 16-13-101-008-0000 16-13-101-01-00000 16-13-101-01-00000 16-13-101-01-00000 16-13-101-01-00000 16-13-101-01-00000 | 149 N LOTUS AVE 166 N LA CROSSE AVE 4604 W HURON ST 4502 W WASHINGTON BLVD 46458 W LAKE ST 4409 W LAKE ST 4409 W LAKE ST 4648 W MAYPOLE AVE 1816 W 14TH ST 4040 W JACKSON BLVD 3049 W POLK ST 4052 W CARROLL AVE 4012 W MONROE ST 4311 W GLADYS AVE 1251 W ADAMS ST 1411 W FILLIMORE ST 2126 W POLK ST 2841 W LEXINGTON ST 3103 W MONROE ST 1827 W HASTINGS ST 2844 W ROOSEVELT RD 22 S WHIPPLE ST 3007 W MADISON ST 2843 W FLOURNOY ST 3426 W MONROE ST 3430 W MONROE ST | Owned by City | RS-3 RT-4 M1-1 RT-4 PMD 9 M1-2 PD 30 RT-4 RS-3 RT-4 RT-4 PD 30 RT-4 PD 30 RT-4 PD 30 RT-4 RM-5 PD 30 RT-4 RM-5 RM-5 RM-5 RM-5 RM-5 RM-5 RM-5 RM-5 | 28 AUSTIN 28 AUSTIN 28 AUSTIN 28 WEST GARFIELD PARK 28 AUSTIN 28 WEST GARFIELD PARK 28 AUSTIN 28 WEST GARFIELD PARK 28 AUSTIN 28 NEAR WEST SIDE 28 WEST GARFIELD PARK 28 EAST GARFIELD PARK 28 WEST GARFIELD PARK 28 WEST GARFIELD PARK 28 WEST GARFIELD PARK 28 NEAR WEST SIDE 28 NEAR WEST SIDE 28 NEAR WEST SIDE 28 EAST GARFIELD PARK 28 AUST GARFIELD PARK 28 AUST GARFIELD PARK 28 EAST GARFIELD PARK 28 WEST GARFIELD PARK | Unverified Unverified Unverified Unverified Unverified Verified Unverified Verified Verified Verified Verified Verified Verified Verified Unverified Unverified Unverified Unverified Unverified Unverified Unverified Unverified Verified Verified Verified Verified Unverified Unverified Unverified Unverified Unverified Unverified Unverified Unverified | 4/23/1968 - 8/16/1999 - 2/26/1991 - 10/30/1980 - 7/10/1980 - 8/20/1975 |
| 16-09-316-006-0000 16-09-418-017-0000 16-10-103-040-0000 16-10-326-040-0000 16-10-326-040-0000 16-10-399-001-0000 16-10-315-005-0000 17-19-213-037-0000 16-13-313-005-0000 16-13-313-005-0000 16-13-313-005-0000 16-15-220-018-0000 17-17-113-051-0000 17-17-138-050-0000 17-18-312-067-0000 16-13-301-0000 16-13-301-0000 16-13-301-0000 16-13-301-0000 16-13-301-0000 16-13-102-0000 16-13-102-0000 16-13-102-0000 16-13-102-0000 16-13-102-0000 16-13-102-0000 16-13-102-0000 16-13-102-0000 16-13-102-0000 16-13-102-00000 16-13-102-00000 16-13-102-00000 16-13-102-00000 16-13-307-007-00000 16-13-202-014-0000 16-13-202-014-0000 16-13-202-014-0000 16-13-202-014-0000 16-13-302-040-0000 | 149 N LOTUS AVE 166 N LA CROSSE AVE 4604 W HURON ST 4502 W WASHINGTON BLVD 46458 W LAKE ST 4409 W LAKE ST 4409 W LAKE ST 4409 W LAKE ST 4404 W JACKSON BLVD 3049 W POLK ST 4052 W CARROLL AVE 4012 W MONNOE ST 4311 W GLADYS AVE 1251 W ADAMS ST 1411 W FILLIMORE ST 2126 W POLK ST 2841 W LEXINGTON ST 3103 W MONNOE ST 1827 W HASTINGS ST 2844 W W COSEVELT RD 22 S WHIPPLE ST 3007 W MADISON ST 2843 W FLOURNOY ST 3426 W MONNOE ST 34309 W MADISON ST 43109 W MADISON ST 4326 W MONNOE ST 4339 W MADISON ST 4316 W VAN BUREN ST 3356 W ADAMS ST 606 S FRANCISCO AVE | Owned by City | RS-3 RT-4 M1-1 RT-4 PMD 9 M1-2 PD 30 RT-4 RT-4 RT-4 RT-4 PD 30 RT-4 PD 30 RT-4 RM-5 PD 30 RT-4 RM-5 PD 30 RT-4 RM-5 PD 30 RT-4 RM-5 PD 30 RT-4 RM-5 RM-6 RM-6 RM-6 RM-6 RM-6 RM-6 RM-6 RM-6 | 28 AUSTIN 28 AUSTIN 28 AUSTIN 28 WEST GARFIELD PARK 28 AUSTIN 28 WEST GARFIELD PARK 28 AUSTIN 28 WEST GARFIELD PARK 28 AUSTIN 28 NEAR WEST SIDE 28 WEST GARFIELD PARK 28 EAST GARFIELD PARK 28 WEST GARFIELD PARK 28 WEST GARFIELD PARK 28 WEST GARFIELD PARK 28 NEAR WEST SIDE 28 NEAR WEST SIDE 28 NEAR WEST SIDE 28 EAST GARFIELD PARK 28 AUST GARFIELD PARK 28 AUST GARFIELD PARK 28 EAST GARFIELD PARK 28 WEST GARFIELD PARK 28 EAST GARFIELD PARK | Unverified Unverified Unverified Unverified Unverified Unverified Unverified Unverified Verified Verified Verified Verified Verified Verified Unverified Unverified Unverified Unverified Unverified Unverified Unverified Unverified Verified Verified Verified Unverified | 4/23/1968 - 8/16/1999 - 2/26/1991 - 10/30/1980 - 7/10/1980 - 8/20/1975 |
| 16-09-316-006-0000 16-09-418-017-0000 16-10-103-040-0000 16-10-326-040-0000 16-10-326-040-0000 16-10-310-0000 16-10-311-008-0000 17-19-213-037-0000 16-13-313-005-0000 16-13-313-005-0000 16-15-220-018-0000 17-17-113-051-0000 17-17-13-051-0000 17-18-312-067-0000 16-13-311-008-0000 17-19-213-012-0000 16-13-311-005-0000 17-18-312-067-0000 16-13-310-005-0000 16-13-101-026-0000 16-13-101-026-0000 16-13-101-026-0000 16-13-101-026-0000 16-13-101-026-0000 16-13-101-026-0000 16-13-101-026-0000 16-13-101-026-0000 16-13-101-026-0000 16-13-101-026-0000 16-13-101-026-0000 16-13-101-026-0000 16-13-101-026-0000 16-13-200-014-0000 16-13-200-014-0000 16-15-200-014-0000 16-15-200-014-0000 16-15-200-014-0000 16-16-206-033-0000 | 149 N LOTUS AVE 166 N LA CROSSE AVE 4604 W HURON ST 4502 W WASHINGTON BLVD 4658 W LAKE ST 4409 W LAKE ST 4409 W LAKE ST 4409 W LAKE ST 4040 W JACKSON BLVD 3049 W POLK ST 4052 W CARROLL AVE 4012 W MONROE ST 4311 W GLADYS AVE 1251 W ADAMS ST 1411 W FILLMORE ST 2126 W POLK ST 2841 W LEXINGTON ST 3103 W MONROE ST 1827 W HASTINGS ST 2844 W ROOSEVELT RD 22 S WHIPPLE ST 3007 W MADISON ST 24326 W MONROE ST 4309 W MADISON ST 4326 W MONROE ST 4329 W MADISON ST 4326 W MONROE ST 4330 W MONROE ST 4330 W MONROE ST 4310 W MONROE ST 4310 W MONROE ST 4329 W MONROE ST 4330 W MONROE ST 4300 W MONROE ST 4300 W MONROE ST 4300 W MONROE ST 4300 W MADISON ST 4316 W VAN BUREN ST 3356 W ADAMS ST | Owned by City | RS-3 RT-4 M1-1 RT-4 PMD 9 M1-2 PD 30 RT-4 RT-4 RT-4 PD 30 RT-4 PD 30 RT-4 PD 30 RT-4 PD 30 RT-4 RM-5 PD 30 RT-4 RM-5 RT-4 RM-5 RT-4 RM-5 RT-4 RM-5 RT-4 RM-5 RT-4 RM-5 RT-4 RM-5 RT-4 RM-5 RT-4 RM-5 RT-4 RM-5 RT-4 RM-5 RT-4 RM-5 RT-4 RM-5 RT-4 RM-5 RT-4 RM-5 RT-4 RM-5 RT-4 RM-5 RT-4 RM-5 RT-4 RM-5 RT-4 RM-5 RT-4 RM-5 RT-4 RM-5 RT-4 RM-5 RT-4 RM-5 RT-4 RM-5 RT-4 RM-5 RT-4 RM-5 RT-4 RM-5 RT-4 RM-5 RT-4 RM-5 RT-4 RM-5 RT-4 RM-5 RT-4 RM-5 RT-4 RM-5 RT-4 RM-5 RT-4 RM-5 RT-4 RM-5 RT-4 RM-5 RT-4 RM-5 RT-4 RM-5 RT-4 RM-5 RT-4 RM-5 RT-4 RM-5 RT-4 RM-5 RT-4 RM-5 RT-4 RM-5 RT-4 RM-5 RT-4 RM-5 RT-4 RM-5 RT-4 RM-5 RT-4 RM-5 RT-4 RM-5 RT-4 RM-5 RT-4 RM-5 RT-4 RM-5 RT-4 RM-5 RT-4 RM-5 RT-4 RM-5 RT-4 RM-5 RT-4 RM-5 RT-4 RM-5 RT-4 RM-5 RT-4 RM-5 RT-4 RM-5 RT-4 RM-5 RT-4 RM-5 RT-4 RM-5 RT-4 RM-5 RT-4 RM-5 RT-4 RT-4 RT-4 RT-4 RT-4 RT-4 RT-4 RT-4 | 28 AUSTIN 28 AUSTIN 28 AUSTIN 28 WEST GARFIELD PARK 28 AUSTIN 28 WEST GARFIELD PARK 28 AUSTIN 28 WEST GARFIELD PARK 28 AUSTIN 28 NEAR WEST SIDE 28 WEST GARFIELD PARK 28 NEAR WEST SIDE 28 NEAR WEST SIDE 28 NEAR WEST SIDE 28 EAST GARFIELD PARK 28 EAST GARFIELD PARK 28 NEAR WEST SIDE 28 SAST GARFIELD PARK 28 AUST GARFIELD PARK 28 EAST GARFIELD PARK 28 WEST GARFIELD PARK | Unverified Unverified Unverified Unverified Unverified Verified Unverified Unverified Unverified Unverified Unverified Unverified Unverified Verified Verified Verified Unverified | 4/23/1968 - 8/16/1999 - 2/26/1991 - 10/30/1980 - 7/10/1980 - 8/20/1975 |
| 16-09-316-006-0000 16-09-418-017-0000 16-10-103-040-0000 16-10-326-040-0000 16-10-326-040-0000 16-10-315-005-0000 17-19-213-037-0000 16-13-313-005-0000 16-13-313-005-0000 16-15-220-018-0000 17-17-113-051-0000 17-17-13-051-0000 17-18-312-067-0000 16-13-311-008-0000 17-19-213-012-0000 16-13-311-008-0000 16-13-311-008-0000 16-13-310-0000 16-13-307-007-0000 16-13-307-007-0000 16-13-307-007-0000 16-15-220-018-0000 16-13-307-007-0000 16-13-307-007-0000 16-13-307-007-0000 16-13-307-007-0000 16-13-307-007-0000 16-13-307-007-0000 16-13-307-007-0000 16-13-307-007-0000 16-13-307-007-0000 16-13-307-007-0000 16-13-307-007-0000 16-13-307-007-0000 16-13-307-007-0000 16-13-307-007-0000 16-13-307-007-0000 16-13-307-007-0000 16-13-307-007-0000 16-13-307-007-0000 16-13-307-007-0000 16-13-307-00000 16-13-301-00000 16-13-331-010-00000 16-13-331-010-00000 | 149 N LOTUS AVE 166 N LA CROSSE AVE 4604 W HURON ST 4502 W WASHINGTON BLVD 4658 W LAKE ST 4409 W LAKE ST 4409 W LAKE ST 4409 W LAKE ST 4404 W JACKSON BLVD 3049 W POLK ST 4052 W CARROLL AVE 4012 W MONROE ST 4311 W GLADYS AVE 1251 W ADAMS ST 1411 W FILLMORE ST 1216 W POLK ST 1827 W HASTINGS ST 2841 W LEXINGTON ST 3103 W MONROE ST 1827 W HASTINGS ST 2844 W ROOSEVELT RD 22 S WHIPPLE ST 3007 W MADISON ST 2843 W FLOURNOY ST 3426 W MONROE ST 4399 W MADISON ST 4316 W VAN BUREN ST 3356 W ADAMS ST 606 5 FRANCISCO AVE 1115 S MOZART ST 1127 S MOZART ST | Owned by City | RS-3 RT-4 M1-1 RT-4 PMD 9 M1-2 PD 30 RT-4 RT-4 RT-4 PD 30 RT-4 PD 30 RT-4 PD 30 RT-4 PD 30 RT-4 RM-5 PD 30 RT-4 RM-5 PD 30 RT-4 RM-5 PD 30 RT-4 RM-5 RT-4 RM-5 RT-4 RM-5 RT-4 RM-5 RT-4 RM-5 RT-4 RM-5 RT-4 RM-5 RT-4 RM-5 RT-4 RM-5 RT-4 RM-5 RT-4 RM-5 RT-4 RM-5 RT-4 RM-5 RT-4 RM-5 RT-4 RM-5 RT-4 RM-5 RT-4 RM-5 RT-4 RM-5 RT-4 RM-5 RT-4 RM-5 RT-4 RM-5 RT-4 RM-5 RT-4 RM-5 RT-4 RM-5 RT-4 RM-5 RT-4 RM-5 RT-4 RM-5 RT-4 RM-5 RT-4 RM-5 RT-4 RM-5 RT-4 RM-5 RT-4 RM-5 RT-4 RM-5 RT-4 RM-5 RT-4 RM-5 RT-4 RM-5 RT-4 RM-5 RT-4 RM-5 RT-4 RM-5 RT-4 RM-5 RT-4 RM-5 RT-4 RM-5 RT-4 RM-5 RT-4 RM-5 RT-4 RM-5 RT-4 RM-5 RT-4 RM-5 RT-4 RM-5 RT-4 RM-5 RT-4 RM-5 RT-4 RM-5 RT-4 RM-5 RT-4 RM-5 RT-4 RM-5 RT-4 RM-5 RT-4 RM-5 RT-4 RM-5 RT-4 RM-5 RT-4 RM-5 RT-4 RM-5 RT-4 RM-5 RT-4 RM-5 RT-4 RM-5 RT-4 RM-5 RT-4 RM-5 RT-4 RT-4 RT-4 RT-4 RT-4 RT-4 RT-5 RT-4 RT-4 RT-5 RT-4 RT-5 RT-5 RT-5 RT-5 RT-5 RT-6 RT-6 RT-6 RT-6 RT-6 RT-6 RT-6 RT-6 | 28 AUSTIN 28 AUSTIN 28 AUSTIN 28 WEST GARFIELD PARK 28 AUSTIN 28 WEST GARFIELD PARK 28 AUSTIN 28 WEST GARFIELD PARK 28 AUSTIN 28 NEAR WEST SIDE 28 WEST GARFIELD PARK 28 WEST GARFIELD PARK 28 WEST GARFIELD PARK 28 WEST GARFIELD PARK 28 NEAR WEST SIDE 28 NEAR WEST SIDE 28 NEAR WEST SIDE 28 SAT GARFIELD PARK 28 EAST GARFIELD PARK 28 AUST GARFIELD PARK 28 AUST GARFIELD PARK 28 EAST GARFIELD PARK 2 | Unverified Unverified Unverified Unverified Unverified Verified Unverified Unverified Unverified Unverified Unverified Unverified Unverified Verified Verified Unverified | 4/23/1968 - 8/16/1999 - 2/26/1991 - 10/30/1980 - 7/10/1980 - 8/20/1975 |
| 16-09-316-006-0000 16-09-418-017-0000 16-10-103-040-0000 16-10-326-040-0000 16-10-309-001-0000 16-10-315-005-0000 16-10-315-005-0000 16-13-313-005-0000 16-13-313-005-0000 16-15-220-018-0000 16-15-220-018-0000 17-17-328-050-0000 17-17-328-050-0000 17-18-312-067-0000 16-13-107-0000 16-13-107-0000 16-13-107-0000 16-13-107-0000 16-13-107-0000 16-13-107-0000 16-13-107-0000 16-13-107-0000 16-13-107-0000 16-13-107-0000 16-13-107-0000 16-13-107-0000 16-13-107-0000 16-13-107-0000 16-13-107-0000 16-13-107-0000 16-13-107-0000 16-13-107-0000 16-13-107-0000 16-13-107-0000 16-13-107-0000 16-13-107-0000 16-13-107-0000 16-13-107-0000 16-13-107-0000 16-13-107-0000 16-13-107-0000 16-13-107-0000 16-13-107-0000 16-13-107-0000 16-13-107-0000 16-13-331-005-0000 | 149 N LOTUS AVE 166 N LA CROSSE AVE 4604 W HURON ST 4502 W WASHINGTON BLVD 4645 W LAKE ST 4648 W LAKE ST 4648 W MAYPOLE AVE 1816 W 14TH ST 4000 W JACKSON BLVD 3049 W POLK ST 4052 W CARROLL AVE 4012 W MONROE ST 4311 W GLADYS AVE 1251 W ADAMS ST 1411 W FILLMORE ST 1216 W POLK ST 13103 W MONROE ST 1827 W HASTINGS ST 2844 W LEXINGTON ST 3103 W MONROE ST 1827 W HASTINGS ST 2844 W ROOSEVELT RD 22 S WHIPPLE ST 3007 W MADISON ST 3426 W MONROE ST 4319 W MADISON ST 4326 W MONROE ST 4319 W MADISON ST 4326 W MONROE ST 4319 W MADISON ST 4310 W MADISON ST 4316 W MONROE ST 4310 W MADISON ST 4316 W MONROE ST 4319 W MADISON ST 4316 W MONROE ST 4309 W MADISON ST 4316 W ADAMS ST 606 S FRANCISCO AVE 1115 S MOZART ST | Owned by City | RS-3 RT-4 M1-1 RT-4 PMD 9 M1-2 PD 30 RT-4 RT-4 RT-4 RT-4 RT-3 RT-4 RT-4 RT-3 RT-4 RM-5 RT-4 RT-4 RT-4 RT-4 RT-4 RT-4 RT-4 RT-4 | 28 AUSTIN 28 AUSTIN 28 AUSTIN 28 WEST GARFIELD PARK 28 AUSTIN 28 WEST GARFIELD PARK 28 AUSTIN 28 WEST GARFIELD PARK 28 AUSTIN 28 NEAR WEST SIDE 28 WEST GARFIELD PARK 28 EAST GARFIELD PARK 28 WEST GARFIELD PARK 28 WEST GARFIELD PARK 28 WEST GARFIELD PARK 28 NEAR WEST SIDE 28 EAST GARFIELD PARK 28 WEST GARFIELD PARK 28 MEST GARFIELD PARK 28 EAST GARFIELD PARK 28 MEST GARFIELD PARK 28 NORTH LAWNDALE 28 NORTH LAWNDALE 28 NORTH LAWNDALE 28 EAST GARFIELD PARK | Unverified Unverified Unverified Unverified Unverified Unverified Unverified Unverified Verified Verified Verified Verified Verified Verified Unverified | 4/23/1968 - 8/16/1999 - 2/26/1991 - 10/30/1980 - 7/10/1980 - 8/20/1975 |
| 16-09-316-006-0000 16-09-418-017-0000 16-10-103-040-0000 16-10-326-040-0000 16-10-309-001-00000 16-10-315-005-00000 17-19-213-037-00000 16-13-313-005-0000 16-13-313-005-0000 16-15-220-018-0000 17-17-213-037-00000 16-15-220-018-0000 17-17-328-050-0000 17-18-312-067-00000 16-13-101-005-00000 16-13-101-005-00000 16-13-101-005-00000 16-13-101-005-00000 16-13-101-005-00000 16-13-101-005-00000 16-13-101-005-00000 16-13-101-005-00000 16-13-101-005-00000 16-13-101-005-00000 16-13-101-005-00000 16-13-101-005-00000 16-13-101-005-00000 16-13-101-005-00000 16-13-101-005-00000 16-13-101-005-00000 16-13-101-005-00000 16-13-101-005-00000 16-13-101-005-00000 16-13-101-005-00000 16-13-101-005-00000 16-13-101-005-00000 16-13-101-005-00000 16-13-101-005-00000 16-13-101-005-00000 16-13-101-000000 16-13-101-000000 16-13-101-000000 16-13-311-010-00000 16-13-311-010-00000 16-13-311-010-00000 16-13-101-000000 16-13-101-0000000 | 149 N LOTUS AVE 166 N LA CROSSE AVE 4604 W HURON ST 4502 W WASHINGTON BLVD 4645 W LAKE ST 4648 W LAKE ST 4648 W MAYPOLE AVE 1816 W 14TH ST 4052 W CARROLL AVE 4012 W MONROE ST 4311 W GLADYS AVE 1251 W ADAMS ST 1411 W FILLMORE ST 1216 W POLK ST 13133 W MONROE ST 1827 W HASTINGS ST 2844 W LEXINGTON ST 3030 W MONROE ST 1827 W HASTINGS ST 2844 W ROOSEVELT RD 22 S WHIPPLE ST 3007 W MADISON ST 3426 W MONROE ST 4319 W MADISON ST 4310 W MADISON ST 4310 W MADISON ST 4310 W MADISON ST 43116 W JAN BUREN ST 3356 W ADAMS ST 1127 S MOZART ST | Owned by City | RS-3 RT-4 M1-1 RT-4 PMD 9 M1-2 PD 30 RT-4 RT-4 RT-4 RT-4 PD 30 RT-4 PD 30 RT-4 RM-5 PD 30 RT-4 RM-5 PD 30 RT-4 RM-5 RT-4 RM-5 RT-4 RM-5 RT-4 RM-5 RT-4 RM-5 RT-4 RM-5 RT-4 RM-5 RT-4 RM-5 RT-4 RM-5 RT-4 RM-5 RT-4 RM-5 RT-4 RM-5 RT-4 RM-5 RT-4 RM-5 RT-4 RM-5 RT-4 RM-5 RT-4 RM-5 RT-4 RT-4 RM-5 RT-4 RT-4 RM-5 RT-4 RT-4 RM-5 RT-4 RT-4 RM-5 RT-4 RT-4 RM-5 RT-4 RT-4 RT-4 RT-4 RT-4 RT-4 RM-5 RT-4 RT-4 RT-4 RT-4 RT-4 RT-4 RT-4 RT-4 | 28 AUSTIN 28 AUSTIN 28 AUSTIN 28 AUSTIN 28 WEST GARFIELD PARK 28 AUSTIN 28 WEST GARFIELD PARK 28 AUSTIN 28 NEST GARFIELD PARK 28 EAST GARFIELD PARK 28 WEST GARFIELD PARK 28 MEST GARFIELD PARK 28 NEAR WEST SIDE 28 NEAR WEST GARFIELD PARK 28 EAST GARFIELD PARK 28 WEST GARFIELD PARK 28 MEST GARFIELD PARK 28 NORTH LAWNDALE 28 NORTH LAWNDALE 28 NORTH LAWNDALE 28 NORTH LAWNDALE 28 EAST GARFIELD PARK | Unverified Unverified Unverified Unverified Unverified Verified Unverified | 4/23/1968 - 8/16/1999 - 2/26/1991 - 10/30/1980 - 7/10/1980 - 8/20/1975 |
| 16-09-316-006-0000 16-09-418-017-0000 16-10-103-040-0000 16-10-326-040-0000 16-10-326-040-0000 16-10-315-005-0000 17-19-213-037-0000 16-13-313-005-0000 16-13-313-005-0000 16-15-220-018-0000 17-17-113-051-0000 17-17-113-051-0000 17-17-1328-050-0000 17-18-312-067-0000 16-13-311-008-0000 17-19-213-012-0000 16-13-311-008-0000 16-13-310-0000 16-13-307-007-0000 16-13-307-007-0000 16-13-307-007-0000 16-13-307-007-0000 16-13-307-007-0000 16-13-307-007-0000 16-13-307-007-0000 16-13-307-007-0000 16-13-307-007-0000 16-13-307-007-0000 16-13-307-007-0000 16-13-307-007-0000 16-13-307-007-0000 16-13-307-007-0000 16-13-307-007-0000 16-13-307-007-0000 16-13-307-007-0000 16-13-307-007-0000 16-13-307-007-0000 16-13-307-007-0000 16-13-307-007-0000 16-13-307-00000 16-13-301-00000 16-13-31-101-00000 16-13-101-101-00000 16-13-11-101-00000 16-13-11-11-11-101-00000 | 149 N LOTUS AVE 166 N LA CROSSE AVE 4604 W HURON ST 4502 W WASHINGTON BLVD 46458 W LAKE ST 4409 W LAKE ST 4409 W LAKE ST 4409 W JAKE ST 4409 W JACKSON BLVD 3049 W POLK ST 4012 W MONNOE ST 4311 W GLADYS AVE 1251 W ADAMS ST 1411 W FILLMORE ST 1216 W POLK ST 18281 W LEXINGTON ST 1303 W MONROE ST 1827 W HASTINGS ST 2844 W LEXINGTON ST 1303 W MONROE ST 1827 W HASTINGS ST 2844 W ROOSEVELT RD 22 S WHIPPLE ST 3007 W MADISON ST 2843 W FLOURNOY ST 4326 W MONROE ST 4399 W MADISON ST 4305 W FLOURNOY ST 4306 S FRANCISCO AVE 1115 S MOZART ST 1117 S MOZART ST 1212 S W FLOURNOY ST 1112 S MOZART ST 1219 W FLOURNOY ST 1112 S MOZART ST 1219 W FLOURNOY ST 1219 W FLOURNOY ST 1219 W FLOURNOY ST 1115 S MOZART ST 1219 W FLOURNOY ST 1112 S MOZART ST 1219 W FLOURNOY ST 1121 W FLOURNOY ST 1131 W FLOURNOY ST 1131 W FLOURNOY ST | Owned by City | RS-3 RT-4 M1-1 RT-4 PMD 9 M1-2 PD 30 RT-4 RT-4 RT-4 PD 30 RT-4 PD 30 RT-4 PD 30 RT-4 PD 30 RT-4 RM-5 PD 30 RT-4 RM-5 PD 30 RT-4 RM-5 PD 30 RT-4 RM-5 RT-4 RM-5 RT-4 RM-5 RT-4 RM-5 RT-4 RM-5 RT-4 RM-5 RT-4 RM-5 RT-4 RM-5 RT-4 RM-5 RT-4 RM-5 RT-4 RM-5 RT-4 RM-5 RT-4 RM-5 RT-4 RM-5 RT-4 RM-5 RT-4 RM-5 RT-4 RM-5 RT-4 RM-5 RT-4 RM-5 RT-4 RM-5 RT-4 RM-5 RT-4 RM-5 RT-4 RM-5 RT-4 RM-5 RT-4 RM-5 RT-4 RM-5 RT-4 RM-5 RT-4 RM-5 RT-4 RM-5 RT-4 RM-5 RT-4 RM-5 RT-4 RM-5 RT-4 RM-5 RT-4 RM-5 RT-4 RM-5 RT-4 RM-5 RT-4 RM-5 RT-4 RM-5 RT-4 RM-5 RT-4 RM-5 RT-4 RM-5 RT-4 RM-5 RT-4 RM-5 RT-4 RM-5 RT-4 RM-5 RT-4 RM-5 RT-4 RM-5 RT-4 RM-5 RT-4 RM-5 RT-4 RM-5 RT-4 RM-5 RT-4 RM-5 RT-4 RM-5 RT-4 RM-5 RT-4 RM-5 RT-4 RM-5 RT-4 RM-5 RT-4 RM-5 RT-4 RT-4 RT-5 RT-4 RT-5 RT-4 RT-5 RT-4 RT-5 RT-4 RT-5 RT-6 RT-6 RT-6 RT-6 RT-6 RT-6 RT-6 RT-6 | 28 AUSTIN 28 AUSTIN 28 AUSTIN 28 WEST GARFIELD PARK 28 AUSTIN 28 WEST GARFIELD PARK 28 AUSTIN 28 WEST GARFIELD PARK 28 AUSTIN 28 NEAR WEST SIDE 28 WEST GARFIELD PARK 28 WEST GARFIELD PARK 28 WEST GARFIELD PARK 28 WEST GARFIELD PARK 28 NEAR WEST SIDE 28 NEAR WEST SIDE 28 NEAR WEST SIDE 28 NEAR WEST SIDE 28 SAST GARFIELD PARK 28 AUST GARFIELD PARK 28 AUST GARFIELD PARK 28 AUST GARFIELD PARK 28 EAST GARFIELD PARK 28 WEST GARFIELD PARK 28 WEST GARFIELD PARK 28 WEST GARFIELD PARK 28 EAST GARFIELD PARK 28 NORTH LAWNDALE 28 EAST GARFIELD PARK 28 WEST GARFIELD PARK 28 EAST GARFIELD PARK | Unverified Unverified Unverified Unverified Unverified Unverified Unverified Verified Verified Verified Verified Verified Verified Verified Verified Unverified | 4/23/1968 - 8/16/1999 - 2/26/1991 - 10/30/1980 - 7/10/1980 - 8/20/1975 |
| 16-09-316-006-0000 16-09-418-017-0000 16-10-103-040-0000 16-10-326-040-0000 16-10-309-001-00000 16-10-315-005-0000 16-10-315-005-0000 16-13-313-005-0000 16-13-313-005-0000 16-15-203-013-0000 16-15-203-013-0000 16-15-203-013-0000 17-17-113-05-0000 17-17-13-05-0000 17-17-13-105-0000 17-17-13-105-0000 17-18-312-067-0000 16-13-310-0000 16-13-310-0000 16-13-307-0000 16-13-30000 16-13-30000 16-13-30000 16-13-30000 16-13-30000 16-13-30000 16-13-300000 16-13-30000 16-13-30000 16-13-30000 16-13-30000 16-13-30000 16-13-301-00000 16-13-31-00000 16-13-31-00000 16-13-31-00000 16-13-31-00000 16-13-31-00000 16-13-31-00000 16-13-31-00000 16-13-31-00000 16-13-31-00000 16-13-31-00000 16-13-31-00000 16-13-31-00000 16-13-31-00000 16-13-31-00000 16-13-31-00000 16-13-31-00000 | 149 N LOTUS AVE 166 N LA CROSSE AVE 4604 W HURON ST 4502 W WASHINGTON BLVD 4645 W LAKE ST 4648 W MAYPOLE AVE 1816 W 14TH ST 4009 W JACKSON BLVD 3049 W POLK ST 4052 W CARROLL AVE 4012 W MONROE ST 4311 W GLADYS AVE 1251 W ADAMS ST 1411 W FILLMORE ST 1216 W POLK ST 2126 W POLK ST 225 W HORNOR ST 3103 W MONROE ST 3103 W MONROE ST 2841 W LEXINGTON ST 3103 W MONROE ST 2842 W HASTINGS ST 2844 W ROOSEVELT RD 22 SWHIPPLE ST 3007 W MADAISON ST 3426 W MONROE ST 4346 W MONROE ST 4369 W MONROE ST 4369 W MADAISON ST 416 W VAN BUREN ST 3356 W ADAMS ST 1127 S MOZART ST 1127 S MOZART ST 1127 S MOZART ST 4123 W ADAMS ST 4123 W ADAMS ST 4123 W ADAMS ST 41303 W FIFTH AVE 3855 W VAN BUREN ST | Owned by City | RS-3 RT-4 M1-1 RT-4 PMD 9 M1-2 PD 30 RT-4 RT-4 RT-4 RT-4 RT-4 RM-5 PD 30 RT-4 RM-5 RT-4 RT-4 RT-4 RT-4 RT-4 RT-4 RT-4 RT-4 | 28 AUSTIN 28 AUSTIN 28 AUSTIN 28 AUSTIN 28 WEST GARFIELD PARK 28 AUSTIN 28 WEST GARFIELD PARK 28 AUSTIN 28 NEAR WEST GARFIELD PARK 28 EAST GARFIELD PARK 28 WEST GARFIELD PARK 28 NEAR WEST SIDE 28 NORTH LAWNDALE 28 EAST GARFIELD PARK 28 WEST GARFIELD PARK 28 WEST GARFIELD PARK 28 WEST GARFIELD PARK 28 WEST GARFIELD PARK 28 MEST GARFIELD PARK 28 EAST GARFIELD PARK 28 MEST GARFIELD PARK 28 MEST GARFIELD PARK 28 NORTH LAWNDALE 28 EAST GARFIELD PARK 28 WEST GARFIELD PARK | Unverified Unverified Unverified Unverified Unverified Unverified Unverified Verified Verified Verified Verified Verified Verified Unverified | 4/23/1968 - 8/16/1999 - 2/26/1991 - 10/30/1980 - 7/10/1980 - 8/20/1975 |
| 16-09-316-006-0000 16-09-418-017-0000 16-10-103-040-0000 16-10-326-040-0000 16-10-309-001-00000 16-10-311-008-0000 16-10-315-005-0000 17-19-213-037-0000 16-13-313-005-0000 16-13-313-005-0000 16-15-220-018-0000 17-17-313-051-0000 17-17-313-051-0000 17-17-313-051-0000 17-17-313-051-0000 17-18-312-067-0000 16-13-107-031-0000 17-19-213-012-0000 16-13-101-026-0000 16-13-101-026-0000 16-13-101-026-0000 16-13-101-026-0000 16-13-331-005-0000 16-13-331-005-0000 16-13-331-005-0000 16-13-331-005-0000 16-13-331-005-0000 16-13-331-005-0000 16-13-331-005-0000 16-13-331-005-0000 16-13-331-005-0000 16-13-331-005-0000 16-13-311-005-0000 16-13-311-005-0000 16-13-311-005-0000 16-13-311-005-0000 16-13-311-005-0000 16-13-311-005-0000 16-13-311-005-0000 16-13-311-005-0000 16-13-311-005-0000 16-13-311-005-0000 16-13-311-005-0000 16-13-311-00000 16-14-113-001-00000 16-14-113-001-00000 16-14-113-001-00000 | 149 N LOTUS AVE 166 N LA CROSSE AVE 4604 W HURON ST 4502 W WASHINGTON BLVD 4645 W LAKE ST 4648 W LAKE ST 4648 W MAYPOLE AVE 1816 W 14TH ST 4050 W JACKSON BLVD 3049 W POLK ST 4051 W ADAMS ST 4011 W GLADYS AVE 1251 W ADAMS ST 1411 W FILLMORE ST 1216 W POLK ST 1225 W HOSTINGS ST 2841 W LEXINGTON ST 3103 W MONROE ST 1827 W HASTINGS ST 2844 W ROOSEVELT RD 22 S WHIPPLE ST 3007 W MADISON ST 4369 W MADISON ST 4369 W MADISON ST 4379 W FLOURNOY ST 4379 W ADAMS ST 4779 W FLOURNOY ST 4779 W ADAMS ST | Owned by City | RS-3 RT-4 PMID 9 MI-2 PD 30 RT-4 RT-4 RT-4 RT-4 PD 30 RT-4 PD 30 RT-4 PD 30 RT-4 PD 30 RT-4 RM-5 PD 30 RT-4 RM-5 RT-4 RM-5 RT-4 RM-5 RT-4 RM-5 RT-4 RM-5 RT-4 RM-5 RT-4 RM-5 RT-4 RM-5 RT-4 RM-5 RT-4 RM-5 RT-4 RM-5 RT-4 RM-5 RT-4 RM-5 RT-4 RM-5 RT-4 RM-5 RT-4 RM-5 RT-4 RM-5 RT-4 RM-5 RT-4 RM-5 RT-4 RM-5 RT-4 RM-5 RT-4 RM-5 RT-4 RM-5 RT-4 RM-5 RT-4 RM-5 RT-4 RM-5 RT-4 RM-5 RT-4 RM-5 RT-4 RM-5 RT-4 RM-5 RT-4 RM-5 RT-4 RM-5 RT-4 RM-5 RT-4 RM-5 RT-4 RM-5 RT-4 RM-5 RT-4 RM-5 RT-4 RM-5 RT-4 RM-5 RT-4 RM-5 RT-4 RM-5 RT-4 RM-5 RT-4 RT-4 RT-4 RT-4 RT-4 RT-4 RT-4 RT-4 | 28 AUSTIN 28 AUSTIN 28 AUSTIN 28 AUSTIN 28 WEST GARFIELD PARK 28 AUSTIN 28 WEST GARFIELD PARK 28 AUSTIN 28 WEST GARFIELD PARK 28 EAST GARFIELD PARK 28 EAST GARFIELD PARK 28 WEST GARFIELD PARK 28 WEST GARFIELD PARK 28 WEST GARFIELD PARK 28 WEST GARFIELD PARK 28 MEST GARFIELD PARK 28 EAST GARFIELD PARK 28 WEST GARFIELD PARK 28 WEST GARFIELD PARK 28 EAST GARFIELD PARK | Unverified Unverified Unverified Unverified Unverified Verified Unverified | 4/23/1968 - 8/16/1999 - 2/26/1991 - 10/30/1980 - 7/10/1980 - 8/20/1975 |
| 16-09-316-006-0000 16-09-418-017-0000 16-10-030-400-0000 16-10-326-400-0000 16-10-326-400-0000 16-10-315-005-0000 17-19-213-037-0000 16-13-313-005-0000 16-13-313-005-0000 16-13-313-005-0000 16-15-220-018-0000 17-17-113-051-0000 17-17-113-051-0000 17-17-113-051-0000 17-18-312-067-0000 16-13-311-008-0000 16-13-311-008-0000 16-13-310-0000 16-13-310-0000 16-13-307-007-0000 16-13-307-007-0000 16-13-307-007-0000 16-13-307-007-0000 16-13-307-007-0000 16-13-307-007-0000 16-13-307-007-0000 16-13-307-007-0000 16-13-307-007-0000 16-13-301-0000 16-13-301-00000 16-13-301-00000 16-13-301-00000 16-13-301-00000 16-13-301-00000 16-13-301-00000 16-13-301-00000 16-13-301-00000 16-13-301-00000 16-13-301-00000 16-13-1000000 16-13-1000000 16-13-1000000 16-13-113-010-00000 16-13-113-010-00000 16-14-113-001-00000 16-14-113-001-00000 16-14-200-008-00000 16-14-200-008-00000 16-14-200-008-00000 | 149 N LOTUS AVE 166 N LA CROSSE AVE 4604 W HURON ST 4502 W WASHINGTON BLVD 46458 W LAKE ST 4409 W LAKE ST 4409 W LAKE ST 4409 W JAKE ST 4648 W MAYPOLE AVE 1816 W 14TH ST 4012 W MONNOE ST 4012 W MONNOE ST 4311 W GLADYS AVE 1251 W ADAMS ST 1111 W FILLMORE ST 1126 W POLK ST 1827 W HASTINGS ST 2841 W LEXINGTON ST 3103 W MONROE ST 1827 W HASTINGS ST 2844 W ROOSEVELT RD 22 S WHIPPLE ST 3007 W MADISON ST 2843 W FLOURNOY ST 4316 W VAN BUREN ST 3356 W ADAMS ST 606 S FRANCISCO AVE 1115 S MOZART ST 11127 S MOZART ST 11127 S MOZART ST 1127 S MOZART ST 1123 W ADAMS ST 3103 W HOURNOY ST 4116 W VAN BUREN ST 3356 W ADAMS ST 1127 S MOZART ST 1127 S MOZART ST 1127 S MOZART ST 1131 S W FLOURNOY ST 1133 W MADISON ST 3353 W MADISON ST | Owned by City | RS-3 RT-4 M1-1 RT-4 PMD 9 M1-2 PD 30 RT-4 RT-4 RT-4 RT-4 PD 30 RT-4 RT-4 PD 30 RT-4 PD 30 RT-4 RM-5 PD 30 C1-3 RT-4 RM-5 PT 30 RT-4 RM-5 RT-4 RM-5 RT-4 RM-5 RT-4 RT-4 RT-4 RT-4 RT-4 RT-4 RT-4 RT-4 | 28 AUSTIN 28 AUSTIN 28 AUSTIN 28 WEST GARFIELD PARK 28 AUSTIN 28 WEST GARFIELD PARK 28 AUSTIN 28 WEST GARFIELD PARK 28 AUSTIN 28 NEAR WEST SIDE 28 WEST GARFIELD PARK 28 NEAR WEST SIDE 28 SAST GARFIELD PARK 28 AUST GARFIELD PARK 28 AUST GARFIELD PARK 28 EAST GARFIELD PARK 28 WEST GARFIELD PARK 28 WEST GARFIELD PARK 28 WEST GARFIELD PARK 28 WEST GARFIELD PARK 28 EAST GARFIELD PARK 28 WEST GARFIELD PARK 28 EAST GARFIELD PARK 28 WEST GARFIELD PARK 28 EAST GARFIELD PARK | Unverified Unverified Unverified Unverified Unverified Unverified Unverified Verified Verified Verified Verified Verified Verified Verified Verified Unverified | 4/23/1968 - 8/16/1999 - 2/26/1991 - 10/30/1980 - 7/10/1980 - 8/20/1975 |
| 16-09-316-006-0000 16-09-418-017-0000 16-10-103-040-0000 16-10-326-040-0000 16-10-309-001-00000 16-10-315-005-0000 16-10-315-005-0000 16-13-313-005-0000 16-13-313-005-0000 16-15-203-018-0000 16-15-203-018-0000 16-15-200-118-0000 17-18-312-067-0000 17-18-312-067-0000 17-18-312-067-0000 16-13-313-005-0000 17-18-312-067-0000 16-13-310-0000 16-13-310-0000 16-13-300-0000 16-13-300-0000 16-13-300-0000 16-13-300-0000 16-13-300-0000 16-13-300-0000 16-13-300-0000 16-13-300-0000 16-13-300-0000 16-13-310-0000 16-13-310-0000 16-13-310-0000 16-13-310-0000 16-13-310-0000 16-13-310-0000 16-13-310-0000 16-13-310-0000 16-13-311-010-0000 16-13-311-010-0000 16-13-113-010-0000 16-13-113-010-0000 16-13-113-010-0000 16-13-113-010-0000 16-14-113-010-0000 16-14-113-010-0000 16-14-120-000-00000 16-14-120-000-000000 16-14-120-000-0000000000000000000000000000 | 149 N LOTUS AVE 166 N LA CROSSE AVE 4604 W HURON ST 4502 W WASHINGTON BLVD 4645 W LAKE ST 4648 W MAYPOLE AVE 1816 W 14TH ST 4009 W JACKSON BLVD 3049 W POLK ST 4052 W CARROLL AVE 4012 W MONROE ST 4311 W GLADYS AVE 1251 W ADAMS ST 1411 W FILLMORE ST 1216 W POLK ST 225 W POLK ST 3103 W MONROE ST 1827 W HASTINGS ST 2844 W LEXINGTON ST 3103 W MONROE ST 1827 W HASTINGS ST 2844 W FLOURNOY ST 3426 W MONROE ST 3426 W MONROE ST 3450 W MADISON ST 3468 W MONROE ST 3470 W MADISON ST 3468 W MONROE ST 3470 W MADISON ST 3470 W MADISON ST 3470 W MADISON ST 3470 W MADISON ST 3470 W ADAMS ST 3470 W ADAMS ST 3471 W LOURNOY ST 3472 W MADISON ST 3472 W ADAMS ST 3472 W ADAMS ST 3472 W ADAMS ST 3472 W ADAMS ST 3473 W ADAMS ST 3474 W ADAMS ST 3475 W ADAMS ST 3475 W ADAMS ST 3475 W ADAMS ST 3779 W FLOURNOY | Owned by City | RS-3 RT-4 M1-1 RT-4 PMD 9 M1-2 PD 30 RT-4 RT-4 RT-4 RT-4 RT-4 PD 30 RT-4 RM-5 PD 30 RT-4 RM-5 PD 30 RT-4 RM-5 RT-4 RT-4 RT-4 RT-4 RT-4 RT-4 RT-4 RT-4 | 28 AUSTIN 28 AUSTIN 28 AUSTIN 28 AUSTIN 28 WEST GARFIELD PARK 28 AUSTIN 28 WEST GARFIELD PARK 28 AUSTIN 28 NEST GARFIELD PARK 28 EAST GARFIELD PARK 28 EAST GARFIELD PARK 28 WEST GARFIELD PARK 28 WEST GARFIELD PARK 28 WEST GARFIELD PARK 28 WEST GARFIELD PARK 28 NEAR WEST SIDE 28 AUST GARFIELD PARK 28 EAST GARFIELD PARK 28 WEST GARFIELD PARK 28 WEST GARFIELD PARK 28 WEST GARFIELD PARK 28 MEST GARFIELD PARK 28 MEST GARFIELD PARK 28 EAST GARFIELD PARK 28 EAST GARFIELD PARK 28 MEST GARFIELD PARK 28 EAST GARFIELD PARK 28 MEST GARFIELD PARK 28 WEST | Unverified Unverified Unverified Unverified Unverified Unverified Unverified Verified Verified Verified Verified Verified Verified Unverified | 4/23/1968 - 4/23/1968 - 8/16/1999 - 2/26/1991 - 10/30/1980 - 7/10/1980 - 8/20/1975 |
| 16-09-316-006-0000 16-09-418-017-0000 16-10-103-040-0000 16-10-326-040-0000 16-10-309-001-00000 16-10-311-008-0000 16-10-315-005-00000 17-19-213-037-00000 16-13-313-005-00000 16-13-313-005-00000 16-15-220-018-00000 17-17-328-050-00000 17-17-328-050-00000 17-17-328-050-00000 17-17-328-050-00000 17-17-328-050-00000 17-18-312-067-00000 16-13-107-031-00000 16-13-107-031-00000 16-13-101-026-00000 16-13-101-026-00000 16-13-101-026-00000 16-13-101-026-00000 16-13-101-026-00000 16-13-101-026-00000 16-13-101-026-00000 16-13-101-026-00000 16-13-101-026-00000 16-13-101-000000 16-13-101-000000 16-13-101-0000000 16-13-101-000000000000000000000000000000 | 149 N LOTUS AVE 166 N LA CROSSE AVE 4604 W HURON ST 4502 W WASHINGTON BLVD 46458 W LAKE ST 4648 W MAYPOLE AVE 1816 W 14TH ST 4040 W JACKSON BLVD 3049 W POLK ST 4051 W CARROLL AVE 4012 W MONROE ST 4311 W GLADYS AVE 1251 W ADAMS ST 1411 W FILLMORE ST 1216 W POLK ST 1225 W HOSTINGS ST 2241 W LEXINGTON ST 3103 W MONROE ST 1827 W HASTINGS ST 2844 W ROSSEVELT RD 22 S WHIPPLE ST 3007 W MADISON ST 4326 W MONROE ST 4326 W MONROE ST 4350 W MADISON ST 4416 W ADAMS ST 606 S FRANCISCO AVE 1115 S MOZART ST 1127 S MOZART ST 1127 S MOZART ST 1127 S MOZART ST 1123 W FLOURNOY ST 4123 W ADAMS ST 3103 W FIFTH AVE 8355 W VAN BUREN ST 3353 W WADISON ST 4123 W ADAMS ST 3103 W FIFTH AVE 8355 W VAN BUREN ST 5331 W MADISON ST 15331 W MADISON ST | Owned by City | RS-3 RT-4 PMID 9 MI-1 RT-4 PMID 9 MI-2 PD 30 RT-4 RT-4 RT-4 RT-3 RT-4 PD 30 RT-4 RM-5 PD 30 RT-4 RM-5 PD 30 RT-4 RM-5 RT-4 RT-4 RT-4 RT-4 RT-4 RT-4 RT-4 RT-4 | 28 AUSTIN 28 AUSTIN 28 AUSTIN 28 AUSTIN 28 WEST GARFIELD PARK 28 AUSTIN 28 WEST GARFIELD PARK 28 AUSTIN 28 WEST GARFIELD PARK 28 EAST GARFIELD PARK 28 WEST GARFIELD PARK 28 NEAR WEST SIDE 28 NEAR WEST SIDE 28 NEAR WEST SIDE 28 NEAR WEST SIDE 28 SAT GARFIELD PARK 28 EAST GARFIELD PARK 28 WEST GARFIELD PARK 28 WEST GARFIELD PARK 28 WEST GARFIELD PARK 28 WEST GARFIELD PARK 28 EAST GARFIELD PARK 28 WEST GARFIELD PARK 28 WEST GARFIELD PARK 28 EAST GARFIELD PARK | Unverified Unverified Unverified Unverified Unverified Verified Unverified | 4/23/1968 - 4/23/1968 - 8/16/1999 - 2/26/1991 - 10/30/1980 - 7/10/1980 - 8/20/1975 - - 9/2/1970 - 1/20/2000 - - - - - - - - - - - - - |
| 16-09-316-006-0000 16-09-418-017-0000 16-10-030-400-0000 16-10-326-400-0000 16-10-326-400-0000 16-10-315-005-0000 17-19-213-037-0000 16-13-313-005-0000 16-13-313-005-0000 16-13-313-005-0000 16-15-220-018-0000 17-17-113-051-0000 17-17-113-051-0000 17-17-113-051-0000 17-18-312-067-0000 16-13-311-008-0000 16-13-311-008-0000 16-13-310-0000 16-13-310-0000 16-13-307-007-0000 16-13-307-007-0000 16-13-307-007-0000 16-13-307-007-0000 16-13-307-007-0000 16-13-307-007-0000 16-13-307-007-0000 16-13-307-007-0000 16-13-307-007-0000 16-13-301-0000 16-13-301-00000 16-13-301-00000 16-13-301-00000 16-13-301-00000 16-13-301-00000 16-13-301-00000 16-13-301-00000 16-13-301-00000 16-13-301-00000 16-13-301-00000 16-13-301-00000 16-13-301-00000 16-13-1000000 16-13-1000000 16-14-100-000000000000000000000000000000 | 149 N LOTUS AVE 166 N LA CROSSE AVE 4604 W HURON ST 4502 W WASHINGTON BLVD 46458 W LAKE ST 4409 W LAKE ST 4409 W LAKE ST 4409 W JAKE ST 4648 W MAYPOLE AVE 1816 W 14TH ST 4012 W MONNOE ST 4012 W MONNOE ST 4012 W ADAMS ST 1411 W FILMORE ST 2126 W POLK ST 2841 W LEXINGTON ST 3103 W MONROE ST 1827 W HASTINGS ST 2844 W ROSSEVELT RD 22 S WHIPPLE ST 3007 W MADISON ST 2843 W FLOURNOY ST 4316 W VAN BUREN ST 3356 W ADAMS ST 1127 S MOZART ST 1128 W ADAMS ST 1303 W HADISON ST 28358 W ADAMS ST 1060 S FRANCISCO AVE 1115 S MOZART ST 1127 S MOZART ST 1127 S MOZART ST 1128 W ADAMS ST 1303 W HIFTH AVE 3855 W VAN BUREN ST 33531 W MADISON ST 1849 W HASTINGS ST 18533 W MADISON ST 1849 W HASTINGS ST 1850 SW HADISON ST 1849 W HASTINGS ST 1850 SW HADISON ST 1849 W HASTINGS ST 1850 SW HADISON ST 1849 W HASTINGS ST 1850 SW HALITON ST 13312 W LAKE ST | Owned by City | RS-3 RT-4 PMID 9 M1-1 PMD 9 M1-2 PD 30 RT-4 RT-4 RT-4 RT-4 PD 30 RT-4 PD 30 RT-4 PD 30 RT-4 PD 30 RT-4 RM-5 PD 30 C1-3 RT-4 RM-5 PD 30 C1-3 RT-4 RM-5 RT-4 RM-5 RT-4 RT-4 RT-4 RT-4 RT-4 RT-4 RT-4 RT-4 | 28 AUSTIN 28 AUSTIN 28 AUSTIN 28 WEST GARFIELD PARK 28 AUSTIN 28 WEST GARFIELD PARK 28 AUSTIN 28 WEST GARFIELD PARK 28 AUSTIN 28 NEAR WEST SIDE 28 WEST GARFIELD PARK 28 NEAR WEST SIDE 28 SAST GARFIELD PARK 28 EAST GARFIELD PARK 28 WEST GARFIELD PARK 28 WEST GARFIELD PARK 28 WEST GARFIELD PARK 28 WEST GARFIELD PARK 28 EAST GARFIELD PARK 28 WEST GARFIELD PARK 28 EAST GARF | Unverified Unverified Unverified Unverified Unverified Unverified Unverified Verified Verified Verified Verified Verified Verified Verified Unverified Verified | 4/23/1968 - 4/23/1968 - 8/16/1999 - 2/26/1991 - 10/30/1980 - 7/10/1980 - 8/20/1975 |
| 16-09-316-006-0000 16-09-418-017-0000 16-10-30-400-0000 16-10-326-040-0000 16-10-309-001-00000 16-10-315-005-00000 16-10-315-005-00000 16-13-313-005-0000 16-13-313-005-0000 16-15-203-018-0000 16-15-203-018-0000 16-15-200-18-0000 17-18-312-067-0000 16-13-313-005-0000 17-18-312-067-0000 16-13-310-0000 17-19-213-012-0000 16-13-310-0000 16-13-310-0000 16-13-310-0000 16-13-310-0000 16-13-310-0000 16-13-310-0000 16-13-310-0000 16-13-310-0000 16-13-310-0000 16-13-310-0000 16-13-310-0000 16-13-310-0000 16-13-310-0000 16-13-310-0000 16-13-310-0000 16-13-310-0000 16-13-310-0000 16-13-310-0000 16-13-310-0000 16-13-310-0000 16-13-310-0000 16-13-310-0000 16-13-310-0000 16-13-311-00000 16-13-311-00000 16-13-311-00000 16-13-311-00000 16-13-311-00000 16-13-311-00000 16-13-311-00000 16-13-311-00000 16-13-311-00000 16-13-311-00000 16-13-311-00000 16-13-311-00000 16-13-311-00000 16-13-311-00000 16-13-311-00000 16-13-311-00000 16-13-311-000000 16-13-311-000000 16-13-311-000000 16-13-311-000000 16-13-311-000000 16-13-311-00000000 16-13-311-000000000000000000000000000000 | 149 N LOTUS AVE 166 N LA CROSSE AVE 4604 W HURON ST 4502 W WASHINGTON BLVD 4645 W LAKE ST 4648 W MAYPOLE AVE 1816 W 14TH ST 4009 W JACKSON BLVD 3049 W POLK ST 4052 W CARROLL AVE 4012 W MONROE ST 4311 W GLADYS AVE 1251 W ADAMS ST 1411 W FILLMORE ST 1216 W POLK ST 1216 W POLK ST 225 W HORNOR ST 3103 W MONROE ST 1827 W HASTINGS ST 2844 W LEXINGTON ST 3103 W MONROE ST 1827 W HASTINGS ST 2844 W FLOURION ST 3426 W MONROE ST 4316 W MONROE ST 4316 W MONROE ST 4317 W MADISON ST 4369 W MADISON ST 4369 W MADISON ST 4369 W MADISON ST 4316 W VAN BUREN ST 3356 W ADAMS ST 1127 S MOZART ST 1127 S MOZART ST 1127 S MOZART ST 1128 W ADAMS ST 3103 W FIFTH AVE 8855 W VAN BUREN ST 3531 W MADISON ST 4533 W MADISON ST 4533 W MADISON ST 5331 W MADISON ST 5331 W MADISON ST 5333 W MADISON ST | Owned by City | RS-3 RT-4 M1-1 RT-4 PMD 9 M1-2 PD 30 RT-4 RT-4 RT-4 RT-4 RT-4 PD 30 RT-4 RM-5 PD 30 RT-4 RM-5 RT-4 RT-4 RT-4 RT-4 RT-4 RT-4 RT-4 RT-4 | 28 AUSTIN 28 AUSTIN 28 AUSTIN 28 AUSTIN 28 WEST GARFIELD PARK 28 AUSTIN 28 WEST GARFIELD PARK 28 AUSTIN 28 WEST GARFIELD PARK 28 EAST GARFIELD PARK 28 EAST GARFIELD PARK 28 WEST GARFIELD PARK 28 NEAR WEST SIDE 28 AUST GARFIELD PARK 28 EAST GARFIELD PARK 28 WEST GARFIELD PARK 28 WEST GARFIELD PARK 28 WEST GARFIELD PARK 28 WEST GARFIELD PARK 28 EAST GARFIELD PARK 28 WEST GARFIELD PARK 28 EAST GARFIELD PARK 28 E | Unverified Unverified Unverified Unverified Unverified Unverified Unverified Verified Verified Verified Verified Verified Verified Unverified Verified Verified Verified Verified Verified Verified | 4/23/1968 - 4/23/1968 - 8/16/1999 - 2/26/1991 - 10/30/1980 - 7/10/1980 - 8/20/1975 |
| 16-09-316-006-0000 16-09-418-017-0000 16-10-303-040-0000 16-10-309-001-0000 16-10-309-001-0000 16-10-315-005-0000 17-19-213-037-0000 16-13-313-005-0000 16-13-313-005-0000 16-15-220-018-0000 16-15-220-018-0000 17-17-213-037-0000 16-15-220-018-0000 17-17-13-05-0000 17-17-13-05-0000 17-18-312-067-0000 16-13-101-0000 16-13-101-0000 16-13-101-0000 16-13-101-0000 16-13-101-0000 16-13-302-0000 16-13-302-0000 16-13-303-0000 16-13-303-0000 16-13-303-0000 16-13-303-0000 16-13-303-0000 16-13-303-0000 16-13-303-0000 16-13-303-0000 16-13-303-0000 16-13-303-0000 16-13-303-0000 16-13-303-0000 16-13-303-0000 16-13-303-0000 16-13-303-0000 16-13-303-0000 16-13-303-0000 16-13-303-0000 16-13-303-0000 16-13-303-0000 16-13-303-0000 16-13-303-0000 16-13-303-0000 16-13-303-0000 16-13-303-0000 16-13-303-0000 16-13-303-0000 16-13-303-0000 16-13-303-0000 16-13-303-0000 16-13-303-0000 16-13-303-0000 16-13-303-0000 16-13-303-0000 16-13-303-0000 16-13-303-0000 16-13-303-0000 16-13-303-0000 16-13-303-0000 16-13-303-00000 16-13-303-00000 16-13-303-00000 16-13-303-00000 16-13-303-00000 16-13-303-00000 16-13-303-00000 16-13-303-00000 16-13-303-00000 16-13-303-00000 16-13-303-00000 16-13-303-00000 16-13-303-00000 16-13-303-000000000000000000000000000000 | 149 N LOTUS AVE 166 N LA CROSSE AVE 4604 W HURON ST 4502 W WASHINGTON BLVD 46458 W LAKE ST 4648 W MAYPOLE AVE 1816 W 14TH ST 4040 W JACKSON BLVD 3049 W POLK ST 4052 W CARROLL AVE 4012 W MONROE ST 4311 W GLADYS AVE 1251 W ADAMS ST 1411 W FILLMORE ST 1216 W POLK ST 225 W HORNOF ST 1827 W HASTINGS ST 2841 W LEXINGTON ST 3103 W MONROE ST 1827 W HASTINGS ST 2844 W ROOSEVELT RD 22 S WHIPPLE ST 3007 W MADISON ST 4326 W MONROE ST 4330 S W MADISON ST 4416 W ADAMS ST 4508 W MADISON ST 1356 W ADAMS ST 1127 S MOZART ST 1128 S W ADAMS ST 3103 W FIFTH AVE 3855 W VAN BUREN ST 3533 W MADISON ST 15333 W MADISON ST 15333 W MADISON ST 15333 W MADISON ST 1549 W HASTINGS ST 4509 W HASTINGS ST 4509 W ANDISON ST 13128 W LAKE ST 3340 W LAKE ST 33540 W LAKE ST 33540 W LAKE ST 3353 W WALNUT ST | Owned by City | RS-3 RT-4 PMID 9 MI-1 RT-4 PMID 9 MI-2 PD 30 RT-4 RT-4 RT-4 RT-3 RT-4 PD 30 RT-4 RT-4 PD 30 RT-4 RM-5 PD 30 CI-3 RT-4 RM-5 PD 30 RT-4 RM-5 RT-4 RT-4 RT-4 RT-4 RT-4 RT-4 RT-4 RT-4 | 28 AUSTIN 28 AUSTIN 28 AUSTIN 28 AUSTIN 28 WEST GARFIELD PARK 28 AUSTIN 28 WEST GARFIELD PARK 28 AUSTIN 28 WEST GARFIELD PARK 28 EAST GARFIELD PARK 28 WEST GARFIELD PARK 28 NEAR WEST SIDE 28 EAST GARFIELD PARK 28 WEST GARFIELD PARK 28 WEST GARFIELD PARK 28 WEST GARFIELD PARK 28 EAST GARFIELD PARK 28 WEST GARFIELD PARK 28 EAST GARFIELD PARK 28 E | Unverified Unverified Unverified Unverified Unverified Unverified Unverified Verified Verified Verified Verified Verified Verified Verified Unverified Verified Verified Verified Verified Verified Verified Verified Partially Verified | 4/23/1968 - 4/23/1968 - 8/16/1999 - 2/26/1991 - 10/30/1980 - 7/10/1980 - 8/20/1975 |
| 16-09-316-006-0000 16-09-418-017-0000 16-10-030-400-0000 16-10-326-040-0000 16-10-326-040-0000 16-10-315-005-0000 17-19-213-037-0000 16-13-313-005-0000 16-13-313-005-0000 16-13-313-005-0000 16-15-220-018-0000 17-17-113-051-0000 17-17-113-051-0000 17-17-113-051-0000 17-17-13-051-0000 17-18-312-067-0000 16-13-311-008-0000 16-13-311-008-0000 16-13-310-0000 16-13-310-0000 16-13-310-0000 16-13-307-007-0000 16-13-307-007-0000 16-13-307-007-0000 16-13-307-007-0000 16-13-307-007-0000 16-13-303-0000 16-13-303-0000 16-13-303-0000 16-13-301-00000 16-13-310-00000 16-13-310-00000 16-13-310-00000 16-13-310-00000 16-13-310-00000 16-13-310-00000 16-13-310-00000 16-13-310-00000 16-13-310-00000 16-13-310-00000 16-13-310-00000 16-13-310-00000 16-13-100-00000 16-11-11-10000000 16-11-11-10000000 16-11-11-10000000 16-11-11-10000000000 | 149 N LOTUS AVE 166 N LA CROSSE AVE 4604 W HURON ST 4502 W WASHINGTON BLVD 46458 W LAKE ST 4409 W LAKE ST 4409 W LAKE ST 4409 W JAKE ST 4648 W MAYPOLE AVE 1816 W 14TH ST 4012 W MONNOE ST 4012 W MONNOE ST 4311 W GLADYS AVE 1251 W ADAMS ST 1111 W FILLMORE ST 1126 W POLK ST 12841 W LEXINGTON ST 1303 W MONROE ST 1827 W HASTINGS ST 2844 W ROSSEVELT RD 22 S WHIPPLE ST 3007 W MADISON ST 2843 W FLOURNOY ST 4316 W VAN BUREN ST 3356 W ADAMS ST 1127 S MOZART ST 1127 S MOZART ST 1127 S MOZART ST 1127 S MOZART ST 1123 W ADAMS ST 1303 W MADISON ST 1416 W VAN BUREN ST 13356 W ADAMS ST 1056 S FRANCISCO AVE 1115 S MOZART ST 1127 S MOZART ST 1127 S MOZART ST 1323 W HADISON ST 1333 W MADISON ST 1349 W HADISON ST 13531 W MADISON ST 13531 W MADISON ST 1369 W HADISON ST | Owned by City | RS-3 RT-4 PMID 9 M1-1 PMD 9 M1-2 PD 30 RT-4 RT-4 RT-4 RT-4 PD 30 RT-4 RT-4 PD 30 RT-4 PD 30 RT-4 RM-5 PD 30 C1-3 RT-4 RM-5 PD 30 C1-3 RT-4 RM-5 RT-4 RM-5 RT-4 RT-4 RT-4 RT-4 RT-4 RT-4 RT-4 RT-4 | 28 AUSTIN 28 AUSTIN 28 AUSTIN 28 WEST GARFIELD PARK 28 AUSTIN 28 WEST GARFIELD PARK 28 AUSTIN 28 WEST GARFIELD PARK 28 AUSTIN 28 NEAR WEST SIDE 28 WEST GARFIELD PARK 28 NEAR WEST SIDE 28 SAST GARFIELD PARK 28 EAST GARFIELD PARK 28 AUST GARFIELD PARK 28 EAST GARFIELD PARK 28 EAST GARFIELD PARK 28 EAST GARFIELD PARK 28 EAST GARFIELD PARK 28 WEST GARFIELD PARK 28 WEST GARFIELD PARK 28 WEST GARFIELD PARK 28 MEST GARFIELD PARK 28 MEST GARFIELD PARK 28 EAST GARFIELD PARK 28 WEST GARFIELD PARK 28 EAST GARF | Unverified Unverified Unverified Unverified Unverified Unverified Unverified Verified Verified Verified Verified Verified Verified Verified Unverified Verified | 4/23/1968 - 8/16/1999 - 2/26/1991 - 10/30/1980 - 7/10/1980 - 8/20/1975 |
| 16-09-316-006-0000 16-09-418-017-0000 16-10-30-400-0000 16-10-30-400-0000 16-10-309-001-00000 16-10-315-005-00000 16-10-315-005-00000 16-13-313-005-00000 16-13-313-005-00000 16-15-203-018-00000 16-15-203-018-00000 17-18-312-067-00000 16-13-313-005-00000 17-18-312-067-00000 16-13-107-005-00000 16-13-107-005-00000 16-13-107-005-00000 16-13-107-005-00000 16-13-107-005-00000 16-13-107-005-00000 16-13-107-005-00000 16-13-107-005-00000 16-13-107-005-000000 16-13-107-005-0000000000000000000000000000000 | 149 N LOTUS AVE 166 N LA CROSSE AVE 4604 W HURON ST 4502 W WASHINGTON BLVD 4645 W LAKE ST 4648 W MAYPOLE AVE 1816 W 14TH ST 4009 W JACKSON BLVD 3049 W POLK ST 4052 W CARROLL AVE 4012 W MONROE ST 4311 W GLADYS AVE 1251 W ADAMS ST 1411 W FILLMORE ST 12154 W ADAMS ST 1411 W FILLMORE ST 1216 W POLK ST 225 W POLK ST 226 W POLK ST 3103 W MONROE ST 1827 W HASTINGS ST 2844 W ROSSEVELT RD 22 S WHIPPLE ST 3007 W MADISON ST 3426 W MONROE ST 4316 W MONROE ST 4326 W MONROE ST 4326 W MONROE ST 4326 W MONROE ST 4327 W HASTINGS ST 2843 W FLOURNOY ST 3426 W MONROE ST 4309 W MADISON ST 4116 W VAN BUREN ST 3356 W ADAMS ST 1127 S MOZART ST 1127 S MOZART ST 1127 S MOZART ST 1128 W ADAMS ST 3103 W FIFTH AVE 855 W VAN BUREN ST 3531 W MADISON ST 4558 W ADAMS ST 4508 W FULTON ST 3531 W MADISON ST 45331 W MADISON ST 4508 W FULTON ST 3312 W LAKE ST 3253 W WALNUT ST 4428 W LAKE ST 4428 W LAKE ST | Owned by City | RS-3 RT-4 M1-1 RT-4 PMD 9 M1-2 PD 30 RT-4 RT-4 RT-4 RT-4 PD 30 RT-4 RT-5 PD 30 RT-4 RM-5 B3-3 RT-4 RM-5 B3-3 RT-4 RM-5 B3-3 RT-4 RM-5 B3-3 RT-4 RT-4 RM-5 B3-3 RT-4 RT-4 RT-4 RT-4 RT-5 RT-4 RT-4 RT-5 RT-4 RT-5 RT-4 RT-7 RT-1 RT-1 RT-1 RT-1 RT-1 RT-1 RT-1 RT-1 | 28 AUSTIN 28 AUSTIN 28 AUSTIN 28 AUSTIN 28 WEST GARFIELD PARK 28 AUSTIN 28 WEST GARFIELD PARK 28 AUSTIN 28 WEST GARFIELD PARK 28 EAST GARFIELD PARK 28 EAST GARFIELD PARK 28 WEST GARFIELD PARK 28 WEST GARFIELD PARK 28 WEST GARFIELD PARK 28 WEST GARFIELD PARK 28 MEST GARFIELD PARK 28 NEAR WEST SIDE 28 AUST GARFIELD PARK 28 EAST GARFIELD PARK 28 WEST GARFIELD PARK 28 EAST GARFIELD PARK 28 WEST GARFIELD PARK 28 WEST GARFIELD PARK 28 WEST GARFIELD PARK 28 EAST | Unverified Unverified Unverified Unverified Unverified Verified Verified Verified Verified Verified Verified Verified Verified Verified Unverified Verified | 4/23/1968 - 4/23/1968 - 8/16/1999 - 2/26/1991 - 10/30/1980 - 7/10/1980 - 8/20/1975 |
| 16-09-316-006-0000 16-09-418-017-0000 16-10-308-00-0000 16-10-309-001-00000 16-10-309-001-00000 16-10-315-005-00000 17-19-213-037-00000 16-13-313-005-00000 16-13-313-005-00000 16-15-220-018-00000 17-17-13-031-000000 17-17-13-031-00000 17-17-13-031-00000 17-18-312-067-00000 17-18-312-067-00000 16-13-311-008-00000 17-19-213-012-00000 16-13-101-026-00000 16-13-101-026-00000 16-13-101-026-00000 16-13-101-026-00000 16-13-101-026-00000 16-13-101-026-00000 16-13-101-026-00000 16-13-101-026-00000 16-13-101-026-00000 16-13-101-026-00000 16-13-101-026-00000 16-13-101-026-0000000000000000000000000000000 | 149 N LOTUS AVE 166 N LA CROSSE AVE 4604 W HURON ST 4502 W WASHINGTON BLVD 46458 W LAKE ST 4409 W LAKE ST 4409 W LAKE ST 4408 W JAKE ST 4404 W JACKSON BLVD 3049 W POLK ST 4051 W CARROLL AVE 4012 W MONROE ST 4311 W GLADYS AVE 1251 W ADAMS ST 1411 W FILLMORE ST 1215 W POLK ST 1216 W POLK ST 12251 W HASTINGS ST 2841 W LEXINGTON ST 3103 W MONROE ST 1827 W HASTINGS ST 2844 W ROOSEVELT RD 22 S WHIPPLE ST 3007 W MADISON ST 3426 W MONROE ST 4309 W MADISON ST 4316 W MONROE ST 4309 W MADISON ST 1353 W MADISON ST 1127 S MOZART ST 1127 S MOZART ST 1127 S MOZART ST 1127 S MOZART ST 1128 W FLOTRINGY ST 3103 W FIFTH AVE 3855 W VAN BUREN ST 3333 W MADISON ST 1849 W HASTINGS ST 3849 W HASTINGS ST 3859 W AND SUREN ST 3331 W MADISON ST 3332 W MADISON ST 3333 W MADISON ST 3334 W MADISON ST 3353 W MADISON ST 3353 W MADISON ST 3353 W MADISON ST 3360 W HASTINGS ST 3402 W WALNUT ST 3402 W WALNUT ST 3402 W WALNUT ST 34128 W LAKE ST 3457 W CARROLL AVE | Owned by City | RS-3 RT-4 PMID 9 MI-1 RT-4 PMID 9 MI-2 PD 30 RT-4 RT-4 RT-4 RT-3 RT-4 RT-5 PD 30 C1-3 RT-4 RM-5 PD 30 C1-3 RT-4 RM-5 RT-4 RM-5 B3-2 RT-4 RM-5 B3-3 RT-4 RM-5 B3-3 RT-4 RM-5 B3-2 RT-4 RM-5 B3-3 RT-4 RT-4 RT-4 RT-4 RT-4 RT-4 RT-4 RT-4 | 28 AUSTIN 28 AUSTIN 28 AUSTIN 28 AUSTIN 28 WEST GARFIELD PARK 28 AUSTIN 28 WEST GARFIELD PARK 28 AUSTIN 28 WEST GARFIELD PARK 28 EAST GARFIELD PARK 28 WEST GARFIELD PARK 28 NEAR WEST SIDE 28 NEAR WEST SIDE 28 NEAR WEST SIDE 28 NEAR WEST SIDE 28 SAT GARFIELD PARK 28 EAST GARFIELD PARK 28 WEST GARFIELD PARK 28 WEST GARFIELD PARK 28 EAST GARFIELD PARK 2 | Unverified Unverified Unverified Unverified Unverified Unverified Unverified Verified Verified Verified Verified Verified Verified Verified Unverified Verified Unverified Verified Verified Verified Verified Verified Unverified | 4/23/1968 - 8/16/1999 - 2/26/1991 - 10/30/1980 - 7/10/1980 - 8/20/1975 |
| 16-09-316-006-0000 16-09-418-017-0000 16-10-030-400-0000 16-10-326-040-0000 16-10-326-040-0000 16-10-315-005-0000 17-19-213-037-0000 16-13-313-005-0000 16-13-313-005-0000 16-13-313-005-0000 16-15-220-018-0000 17-17-113-051-0000 17-17-113-051-0000 17-17-113-051-0000 17-17-13-051-0000 17-18-312-067-0000 16-13-311-008-0000 16-13-311-008-0000 16-13-311-008-0000 16-13-310-0000 16-13-310-0000 16-13-310-0000 16-13-307-007-0000 16-13-307-007-0000 16-13-307-007-0000 16-13-307-007-0000 16-13-307-007-0000 16-13-303-0000 16-13-303-0000 16-13-303-0000 16-13-301-00000 16-13-301-00000 16-13-301-00000 16-13-301-00000 16-13-301-00000 16-13-301-00000 16-13-301-00000 16-13-301-00000 16-13-301-00000 16-13-301-00000 16-13-1000000 16-11-11-1000000 16-11-11-1000000 16-11-11-1000000 16-11-11-1000000 16-11-11-1000000 16-11-11-1000000 16-11-11-1000000 16-11-11-1000000 16-11-11-1000000 16-11-11-1000000 16-11-11-1000000 16-11-11-1000000 16-11-11-1000000 16-11-11-1000000 16-11-11-1000000 16-11-11-1000000 16-11-11-1000000 16-11-11-1000000 | 149 N LOTUS AVE 166 N LA CROSSE AVE 4604 W HURON ST 4502 W WASHINGTON BLVD 46458 W LAKE ST 4409 W LAKE ST 4409 W LAKE ST 4409 W LAKE ST 4409 W JACKSON BLVD 3049 W POLK ST 4012 W OMNOROE ST 4311 W GLADYS AVE 1251 W ADAMS ST 1111 W FILLMORE ST 1125 W POLK ST 12841 W LEXINGTON ST 1303 W MONROE ST 1827 W HASTINGS ST 2844 W ROSSEVELT RD 22 S WHIPPLE ST 3007 W MADISON ST 24843 W FLOURNOY ST 34026 W MONROE ST 1410 W AND BUREN ST 1355 W ADAMS ST 1127 S MOZART ST 1127 S MOZART ST 1127 S MOZART ST 1127 S MOZART ST 1128 W ADAMS ST 1303 W MADISON ST 1418 W YAN BUREN ST 13356 W ADAMS ST 1026 S FRANCISCO AVE 1115 S MOZART ST 1127 S MOZART ST 1127 S MOZART ST 1333 W MADISON ST 1439 W HASTINGS ST 15331 W MADISON ST 1849 W HASTINGS ST 15331 W MADISON ST 1849 W HASTINGS ST 1530 W HASTINGS ST 1531 W MADISON ST 13412 W LAKE ST 1352 W WALNUT ST 14128 W LAKE ST 13549 W WALNUT ST 14128 W LAKE ST 14357 W CARROLL AVE 18522 W WASHINGTON BLVD | Owned by City | RS-3 RT-4 M1-1 RT-4 PMD 9 M1-2 PD 30 RT-4 RT-4 RT-4 RT-4 PD 30 RT-4 RT-4 PD 30 RT-4 RM-5 PD 30 C1-3 RT-4 RM-5 PD 30 C1-3 RT-4 RM-5 RT-4 RM-5 B3-3 RT-4 RT-4 RT-4 RT-4 RT-4 RT-4 RT-4 RT-4 | 28 AUSTIN 28 AUSTIN 28 AUSTIN 28 WEST GARFIELD PARK 28 AUSTIN 28 WEST GARFIELD PARK 28 AUSTIN 28 WEST GARFIELD PARK 28 AUSTIN 28 NEAR WEST SIDE 28 WEST GARFIELD PARK 28 NEAR WEST SIDE 28 SAST GARFIELD PARK 28 AUST GARFIELD PARK 28 AUST GARFIELD PARK 28 EAST GARFIELD PARK 28 EAST GARFIELD PARK 28 EAST GARFIELD PARK 28 WEST GARFIELD PARK 28 WEST GARFIELD PARK 28 WEST GARFIELD PARK 28 MEST GARFIELD PARK 28 MEST GARFIELD PARK 28 EAST GARFIELD PARK 28 MEST GARFIELD PARK 28 WEST GARFIELD PARK 28 WEST GARFIELD PARK 28 WEST GARFIELD PARK 28 WEST GARFIELD PARK 28 EAST GARFIELD | Unverified Unverified Unverified Unverified Unverified Unverified Unverified Verified Verified Verified Verified Verified Verified Unverified Verified | 4/23/1968 - 8/16/1999 - 2/26/1991 - 10/30/1980 - 7/10/1980 - 8/20/1975 |
| 16-09-316-006-0000 16-09-418-017-0000 16-10-308-00-0000 16-10-309-001-00000 16-10-309-001-00000 16-10-315-005-00000 17-19-213-037-00000 16-13-313-005-00000 16-13-313-005-00000 16-15-203-013-00000 16-15-203-013-0000000000000000000000000000000 | 149 N LOTUS AVE 166 N LA CROSSE AVE 4604 W HURON ST 4502 W WASHINGTON BLVD 4645 W LAKE ST 4648 W MAYPOLE AVE 1816 W 14TH ST 4009 W JACKSON BLVD 3049 W POLK ST 4052 W CARROLL AVE 4012 W MONROE ST 4311 W GLADYS AVE 1251 W ADAMS ST 1411 W FILLMORE ST 1216 W POLK ST 1216 W POLK ST 13103 W MONROE ST 1827 W HASTINGS ST 2841 W LEXINGTON ST 3103 W MONROE ST 1827 W HASTINGS ST 2844 W ROOSEVELT RD 22 S WHIPPLE ST 3007 W MADISON ST 3426 W MONROE ST 4319 W MADISON ST 4319 W MADISON ST 4319 W MADISON ST 1325 W MONROE ST 13103 W MADISON ST 1326 W MONROE ST 13103 W MADISON ST 1416 W JAM BUREN ST 1356 W ADAMS ST 1127 S MOZART ST 1127 S MOZART ST 1127 S MOZART ST 1127 S MOZART ST 1128 W ADAMS ST 1303 W FIFTH AVE 1855 W VAN BUREN ST 13531 W MADISON ST 1458 W WALNUT ST 1459 W HASTINGS ST 1459 W HASTINGS ST 1459 W HASTINGS ST 1459 W HASTINGS ST 1459 W WALNUT ST 14128 W LAKE ST 1428 W LAKE ST 1427 W CARROLL AVE 1428 W LAKE ST 14362 W WASHINGTON BLVD 131 N KEELER AVE | Owned by City | RS-3 RT-4 M1-1 RT-4 PMD 9 M1-2 PD 30 RT-4 RT-4 RT-4 RT-3 RT-4 PD 30 RT-4 RM-5 PD 30 RT-4 RM-5 B3-3 RT-4 RM-5 B3-3 RT-4 RM-5 B3-3 RT-4 RM-5 B3-3 RT-4 RT-4 RT-4 RT-4 RT-4 RT-4 RT-4 RT-4 | 28 AUSTIN 28 AUSTIN 28 AUSTIN 28 AUSTIN 28 WEST GARFIELD PARK 28 AUSTIN 28 WEST GARFIELD PARK 28 AUSTIN 28 WEST GARFIELD PARK 28 EAST GARFIELD PARK 28 EAST GARFIELD PARK 28 WEST GARFIELD PARK 28 WEST GARFIELD PARK 28 WEST GARFIELD PARK 28 WEST GARFIELD PARK 28 MEST SIDE 28 NEAR WEST SIDE 28 NEAR WEST SIDE 28 NEAR WEST SIDE 28 NEAR WEST SIDE 28 SATS GARFIELD PARK 28 EAST GARFIELD PARK 28 WEST GARFIELD PARK 28 WEST GARFIELD PARK 28 WEST GARFIELD PARK 28 EAST G | Unverified Unverified Unverified Unverified Unverified Unverified Verified Verified Verified Verified Verified Verified Verified Unverified Verified Verified Verified Verified Verified Verified Verified Unverified | 4/23/1968 - 8/16/1999 - 2/26/1991 - 10/30/1980 - 7/10/1980 - 8/20/1975 |
| 16-09-316-006-0000 16-09-418-017-0000 16-10-308-00-0000 16-10-309-001-00000 16-10-309-001-00000 16-10-315-005-00000 17-19-213-037-00000 16-13-313-005-00000 16-13-313-005-00000 16-15-220-018-00000 17-17-13-031-00000 17-17-13-031-00000 17-17-13-031-00000 17-18-312-067-00000 17-18-312-067-00000 17-18-312-067-00000 16-13-311-008-00000 17-19-213-012-00000 16-13-101-026-00000 16-13-101-026-00000 16-13-101-026-00000 16-13-101-026-00000 16-13-101-026-00000 16-13-101-026-00000 16-13-101-026-00000 16-13-101-026-00000 16-13-101-026-00000 16-13-101-026-00000 16-13-101-026-00000 16-13-101-026-00000 16-13-101-026-00000 16-13-101-026-00000 16-13-101-026-00000 16-13-101-026-00000 16-13-101-000000 16-13-101-000000 16-13-101-000000000000000000000000000000 | 149 N LOTUS AVE 166 N LA CROSSE AVE 4604 W HURON ST 4502 W WASHINGTON BLVD 46458 W LAKE ST 4409 W LAKE ST 4409 W LAKE ST 4409 W JAKE ST 4404 W JACKSON BLVD 3049 W POLK ST 4012 W MONROE ST 4311 W GLADYS AVE 1251 W ADAMS ST 1411 W FILLMORE ST 1215 W POLK ST 1216 W POLK ST 1225 W HOLK ST 1225 W HOLK ST 1230 W MONROE ST 1303 W MONROE ST 1302 W HOSEVELT RD 122 S WHIPPLE ST 1300 W MONSOE ST 1427 W HASTINGS ST 1428 W HOSEVELT RD 125 WHOSEVELT RD 125 WHIPPLE ST 1300 W MONROE ST 1421 W HOUNROY ST 1426 W MONROE ST 1430 W MADISON ST 1456 W MONROE ST 1450 W MADISON ST 1451 SW MADISON ST 1456 W MONROE ST 1303 W MADISON ST 1310 W FIFTH AVE 1355 W ADAMS ST 1310 W FIFTH AVE 13531 W MADISON ST 1353 W MADISON ST 1459 W HASTINGS ST 1450 W WALNUT ST 1360 W WALNUT ST 1360 W WALNUT ST 1362 W WALNUT ST 1362 W WALNUT ST 1363 W LAKE ST 1365 W CARROLL AVE 1382 W WASHINGTON BLVD 131 N KEELER AVE 131 N KEELER AVE 131 N FLEER RVE 131 N FLEER RVE 131 N FLEER RVE | Owned by City | RS-3 RT-4 PMID 9 MI-1 RT-4 PMID 9 MI-2 PD 30 RT-4 RT-4 RT-4 RT-3 RT-4 RT-5 PD 30 C1-3 RT-4 RM-5 PD 30 C1-3 RT-4 RM-5 RT-4 RT-4 RT-4 RT-4 RT-4 RT-4 RT-4 RT-4 | 28 AUSTIN 28 AUSTIN 28 AUSTIN 28 WEST GARFIELD PARK 28 AUSTIN 28 WEST GARFIELD PARK 28 NEAR WEST SIDE 28 NEAR WEST SIDE 28 NEAR WEST SIDE 28 NEAR WEST SIDE 28 SAST GARFIELD PARK 28 EAST GARFIELD PARK 28 EAST GARFIELD PARK 28 TO ARTIFLED PARK 28 EAST GARFIELD PARK 28 WEST GARFIELD PARK 28 WEST GARFIELD PARK 28 WEST GARFIELD PARK 28 EAST GARFIELD PARK | Unverified Unverified Unverified Unverified Unverified Unverified Unverified Unverified Verified Verified Verified Verified Verified Verified Unverified | 4/23/1968 - 8/16/1999 - 2/26/1991 - 10/30/1980 - 7/10/1980 - 8/20/1975 |
| 16-09-316-006-0000 16-09-418-017-0000 16-10-308-00-0000 16-10-309-001-00000 16-10-309-001-00000 16-10-315-005-00000 17-19-213-037-00000 16-13-313-005-00000 16-13-313-005-00000 16-15-203-013-00000 16-15-203-013-0000000000000000000000000000000 | 149 N LOTUS AVE 166 N LA CROSSE AVE 4604 W HURON ST 4502 W WASHINGTON BLVD 4645 W LAKE ST 4648 W MAYPOLE AVE 1816 W 14TH ST 4009 W JACKSON BLVD 3049 W POLK ST 4052 W CARROLL AVE 4012 W MONROE ST 4311 W GLADYS AVE 1251 W ADAMS ST 1411 W FILLMORE ST 12154 W ADAMS ST 1411 W FILLMORE ST 12154 W ADAMS ST 1411 W FILLMORE ST 1225 W POLK ST 225 W HONNORE ST 1827 W HASTINGS ST 1827 W HASTINGS ST 1828 W HASTINGS ST 1828 W HONNORE ST 1828 W HONNORE ST 1829 W HASTINGS ST 1821 W HASTINGS ST 1824 W ROOSEVELT RD 22 S WHIPPLE ST 3007 W MADISON ST 1840 W MONROE ST 1850 W ADAMS ST 115 S MOZART ST 1127 S MOZART ST 1127 S MOZART ST 1127 S MOZART ST 1127 S MOZART ST 1128 W ADAMS ST 1033 W MADISON ST 1413 W ADAMS ST 1031 W MADISON ST 18313 W MADISON ST 1849 W HASTINGS ST 4505 W FULTON ST 1849 W HASTINGS ST 1850 W LAKE ST 1852 W WASHINGT SN 1845 W LAKE ST 1852 W WASHINGT SN BLVD 131 N KEELER AVE 213 N PULASKI RD 3355 W LAKE ST | Owned by City | RS-3 RT-4 M1-1 RT-4 PMD 9 M1-2 PD 30 RT-4 RT-4 RT-4 RT-3 RT-4 PD 30 RT-4 RM-5 PD 30 RT-4 RM-5 B3-3 RT-4 RM-5 B3-3 RT-4 RM-5 B3-3 RT-4 RM-5 B3-3 RT-4 RT-4 RT-4 RT-4 RT-4 RT-4 RT-4 RT-4 | 28 AUSTIN 28 AUSTIN 28 AUSTIN 28 AUSTIN 28 WEST GARFIELD PARK 28 AUSTIN 28 WEST GARFIELD PARK 28 AUSTIN 28 WEST GARFIELD PARK 28 EAST GARFIELD PARK 28 EAST GARFIELD PARK 28 WEST GARFIELD PARK 28 WEST GARFIELD PARK 28 WEST GARFIELD PARK 28 WEST GARFIELD PARK 28 MEST SIDE 28 NEAR WEST SIDE 28 NEAR WEST SIDE 28 NEAR WEST SIDE 28 NEAR WEST SIDE 28 SATS GARFIELD PARK 28 EAST GARFIELD PARK 28 WEST GARFIELD PARK 28 WEST GARFIELD PARK 28 WEST GARFIELD PARK 28 EAST G | Unverified Unverified Unverified Unverified Unverified Unverified Verified Verified Verified Verified Verified Verified Verified Unverified Verified Verified Verified Verified Verified Verified Verified Unverified | 4/23/1968 - 8/16/1999 - 2/26/1991 - 10/30/1980 - 7/10/1980 - 8/20/1975 |
| 16-09-316-006-0000 16-09-418-017-0000 16-10-30-400-0000 16-10-30-400-0000 16-10-309-001-00000 16-10-315-005-00000 16-10-315-005-00000 16-13-313-005-00000 16-15-213-033-00000 16-15-203-033-0000 16-15-203-033-00000 16-15-203-033-00000 16-15-203-033-00000 17-17-17-13-05-00000 17-17-17-13-05-00000 17-17-13-13-05-00000 17-17-13-13-05-00000 17-19-213-012-00000 16-13-310-000000000000000000000000000000 | 149 N LOTUS AVE 166 N LA CROSSE AVE 4604 W HURON ST 4502 W WASHINGTON BLVD 46458 W LAKE ST 4409 W LAKE ST 4409 W LAKE ST 4409 W JAKE ST 4404 W JACKSON BLVD 3049 W POLK ST 4012 W MONROE ST 4311 W GLADYS AVE 1251 W ADAMS ST 1411 W FILLMORE ST 1215 W POLK ST 1216 W POLK ST 1225 W HOLK ST 1225 W HOLK ST 1230 W MONROE ST 1303 W MONROE ST 1302 W HOSEVELT RD 122 S WHIPPLE ST 1300 W MONSOE ST 1427 W HASTINGS ST 1428 W HOSEVELT RD 125 WHOSEVELT RD 125 WHIPPLE ST 1300 W MONROE ST 1421 W HOUNROY ST 1426 W MONROE ST 1430 W MADISON ST 1456 W MONROE ST 1450 W MADISON ST 1451 SW MADISON ST 1456 W MONROE ST 1303 W MADISON ST 1310 W FIFTH AVE 1355 W ADAMS ST 1310 W FIFTH AVE 13531 W MADISON ST 1353 W MADISON ST 1459 W HASTINGS ST 1450 W WALNUT ST 1360 W WALNUT ST 1360 W WALNUT ST 1362 W WALNUT ST 1362 W WALNUT ST 1363 W LAKE ST 1365 W CARROLL AVE 1382 W WASHINGTON BLVD 131 N KEELER AVE 131 N KEELER AVE 131 N FLEER RVE 131 N FLEER RVE 131 N FLEER RVE | Owned by City | RS-3 RT-4 M1-1 RT-4 PMD 9 M1-2 PD 30 RT-4 RT-4 RT-4 RT-4 RT-4 RM-5 PD 30 RT-4 RM-5 RT-4 RT-4 RT-4 RT-4 RT-4 RT-4 RT-4 RT-4 | 28 AUSTIN 28 AUSTIN 28 AUSTIN 28 AUSTIN 28 WEST GARFIELD PARK 28 AUSTIN 28 WEST GARFIELD PARK 28 AUSTIN 28 WEST GARFIELD PARK 28 AUSTIN 28 NEAR WEST SIDE 28 WEST GARFIELD PARK 28 EAST GARFIELD PARK 28 WEST GARFIELD PARK 28 WEST GARFIELD PARK 28 WEST GARFIELD PARK 28 MEST SIDE 28 NEAR WEST SIDE 28 NORTH LAWNDALE 28 EAST GARFIELD PARK 28 MEST GARFIELD PARK 28 EAST GARFIELD PARK 28 WEST GARFIELD PARK 28 WEST GARFIELD PARK 28 WEST GARFIELD PARK 28 EAST GARFIELD PARK 28 MEST GARFIELD PARK 28 EAST GARFIELD PARK 28 EAST GARFIELD PARK 28 WEST GARFIELD PARK 28 WEST GARFIELD PARK 28 WEST GARFIELD PARK 28 EAST GARFIELD PARK 28 WEST GARFIELD PARK 28 EAST GAR | Unverified Unverified Unverified Unverified Unverified Unverified Unverified Verified Verified Verified Verified Verified Verified Unverified | 4/23/1968 - 8/16/1999 - 2/26/1991 - 10/30/1980 - 7/10/1980 - 8/20/1975 |

| 16-11-411-059-0000 | 3350 W LAKE ST | Owned by City - | B3-3 | 28 EAST GARFIELD PARK | Unverified - | - |
|------------------------------------------|--------------------------------------------|------------------------------------|---------------|------------------------------------------------|--------------------------------------------|---------------------------|
| 16-11-411-061-0000 | 3346 W LAKE ST | Owned by City - | B3-3 | 28 EAST GARFIELD PARK | Unverified - | - |
| 16-10-403-039-0000 | 4000 W CARROLL AVE | Owned by City - | RS-3 | 28 WEST GARFIELD PARK | Unverified - | - |
| 16-09-402-008-0000 | 4852 W LAKE ST | Owned by City - | | 28 AUSTIN | Unverified - | - |
| 16-11-400-002-0000 | 345 N CENTRAL PARK AVE | Owned by City - Owned by City - | | 28 EAST GARFIELD PARK | Unverified - | - |
| 16-11-402-035-0000 16-11-404-025-0000 | 3234 W CARROLL AVE 3454 W FULTON BLVD | Owned by City - Owned by City - | M1-2 RT-4 | 28 EAST GARFIELD PARK 28 EAST GARFIELD PARK | Unverified - Unverified - | - |
| 16-11-404-040-0000 | 3414 W FULTON BLVD | Owned by City - | RT-4 | 28 EAST GARFIELD PARK | Unverified - | _ |
| 16-11-412-033-0000 | 3201 W LAKE ST | Owned by City - | C1-3 | 28 EAST GARFIELD PARK | Unverified - | _ |
| 16-11-305-022-0000 | 3942 W MAYPOLE AVE | Owned by City - | M1-2 | 28 WEST GARFIELD PARK | Unverified - | - |
| 16-16-205-043-0000 | 4920 W ADAMS ST | Owned by City - | RT-4 | 28 AUSTIN | Verified | 10/19/1979 - |
| 16-15-103-017-0000 | 4456 W MONROE ST | Owned by City - | RT-4 | 28 WEST GARFIELD PARK | Unverified - | - |
| 16-15-105-021-0000 | 4603 W MONROE ST | Owned by City - | RS-3 | 28 AUSTIN | Unverified - | = |
| 16-15-107-041-0000 | 4412 W WILCOX ST | Owned by City - | RT-4 | 28 WEST GARFIELD PARK | Unverified - | = |
| 16-15-110-004-0000 | 4525 W WILCOX ST | Owned by City - | RT-4 | 28 WEST GARFIELD PARK | Unverified - | - |
| 16-16-208-002-0000 | 4937 W ADAMS ST | Owned by City - | RT-4 | 28 AUSTIN | Unverified - | - |
| 16-10-420-037-0000 | 4122 W WASHINGTON BLVD | Owned by City - | RT-4 | 28 WEST GARFIELD PARK | Partially Verified | 5/12/1987 - |
| 16-10-421-007-0000 | 4045 W WEST END AVE | Owned by City - | RT-4 | 28 WEST GARFIELD PARK | Unverified - | - |
| 16-11-307-002-0000 | 209 N PULASKI RD | Owned by City - | B3-2 | 28 WEST GARFIELD PARK | Unverified - | = |
| 16-11-308-028-0000 | 3842 W WEST END AVE | Owned by City - | RM-5 | 28 WEST GARFIELD PARK | Partially Verified | 3/9/1982 - |
| 16-11-308-029-0000 | 3838 W WEST END AVE | Owned by City - | RM-5 | 28 WEST GARFIELD PARK | Partially Verified | 8/23/1977 - |
| 17-19-213-030-0000 | 1836 W 14TH ST | Owned by City - | | 28 NEAR WEST SIDE | Verified | 2/27/1979 - |
| 16-24-201-020-0000 16-10-407-012-0000 | 1210 S WASHTENAW AVE 4031 W CARROLL AVE | Owned by City - Owned by City - | C2-2 M1-2 | 28 NORTH LAWNDALE 28 WEST GARFIELD PARK | Unverified - Unverified - | - |
| 16-10-405-005-0000 | 4249 W CARROLL AVE | Owned by City - | RS-3 | 28 WEST GARFIELD PARK | Unverified - | - |
| 16-10-405-006-0000 | 4247 W CARROLL AVE | Owned by City - | RS-3 | 28 WEST GARFIELD PARK | Unverified - | |
| 16-24-209-011-0000 | 1313 S TALMAN AVE | Owned by City - | RT-4 | 28 NORTH LAWNDALE | Unverified - | _ |
| 16-14-202-034-0000 | 3334 W MONROE ST | Owned by City - | RM-5 | 28 EAST GARFIELD PARK | Verified | 3/1/1973 - |
| 16-09-313-035-0000 | 232 N LARAMIE AVE | Owned by City - | RS-3 | 28 AUSTIN | Verified | 4/1/1992 - |
| 16-09-231-035-0000 | 4854 W KINZIE ST | Owned by City - | | 28 AUSTIN | Unverified - | - |
| 16-13-418-018-0000 | 2601 W TAYLOR ST | Owned by City - | C3-2 | 28 NORTH LAWNDALE | Verified | 3/18/1999 - |
| 16-09-315-095-0000 | 155 N PINE AVE | Owned by City - | RS-3 | 28 AUSTIN | Unverified - | - |
| 16-09-419-013-0000 | 172 N CICERO AVE | Owned by City - | B3-2 | 28 AUSTIN | Unverified - | - |
| 16-09-419-014-0000 | 164 N CICERO AVE | Owned by City - | B3-2 | 28 AUSTIN | Unverified - | - |
| 16-10-102-007-0000 | 705 N CICERO AVE | Owned by City - | C1-1 | 28 AUSTIN | Unverified - | - |
| 16-10-102-008-0000 | 701 N CICERO AVE | Owned by City - | C1-1 | 28 AUSTIN | Unverified - | - |
| 16-10-103-010-0000 | 4635 W SUPERIOR ST | Owned by City - | M1-1 | 28 AUSTIN | Unverified - | - |
| 16-10-106-019-0000 | 4711 W ERIE ST | Owned by City - | RS-3 | 28 AUSTIN | Unverified - | - |
| 16-10-107-005-0000 | 4647 W ERIE ST | Owned by City - | | 28 AUSTIN | Unverified - | - |
| 16-13-114-001-0000 | 3065 W FIFTH AVE | Owned by City - | C1-2 | 28 EAST GARFIELD PARK | Unverified - | |
| 16-11-411-003-0000 | 3353 W WALNUT ST | Owned by City - | RT-4 | 28 EAST GARFIELD PARK | Verified | 9/7/1976 - |
| 16-15-215-002-0000 | 4055 W ADAMS ST | Owned by City - | RT-4 | 28 WEST GARFIELD PARK | Partially Verified | 3/11/1977 - |
| 16-13-213-001-0000 | 2659 W ADAMS ST | Owned by City - | RT-4 | 28 EAST GARFIELD PARK | Unverified - | - |
| 16-13-329-024-0000 | 1124 S FRANCISCO AVE | Owned by City - | RT-4 RT-4 | 28 NORTH LAWNDALE | Unverified - | - |
| 16-13-330-017-0000 16-13-326-003-0000 | 1140 S MOZART ST 1107 S ALBANY AVE | Owned by City - Owned by City - | RT-4 | 28 NORTH LAWNDALE 28 NORTH LAWNDALE | Unverified - Unverified - | |
| 17-20-116-009-0000 | 1421 S ASHLAND AVE | Owned by City - | | 28 NEAR WEST SIDE | Unverified - | _ |
| 16-13-107-016-0000 | 3133 W MONROE ST | Owned by City - | RM-5 | 28 EAST GARFIELD PARK | Unverified - | |
| 16-13-326-034-0000 | 1142 S WHIPPLE ST | Owned by City - | C1-3 | 28 NORTH LAWNDALE | Unverified - | - |
| 16-13-100-040-0000 | 3120 W MONROE ST | Owned by City - | RM-5 | 28 EAST GARFIELD PARK | Unverified - | - |
| 16-13-322-010-0000 | 2934 W FILLMORE ST | Owned by City - | RT-4 | 28 NORTH LAWNDALE | Unverified - | - |
| 16-13-322-024-0000 | 2900 W FILLMORE ST | Owned by City - | RT-4 | 28 NORTH LAWNDALE | Unverified - | - |
| 16-13-327-019-0000 | 1104 S SACRAMENTO BLVD | Owned by City - | RT-4 | 28 NORTH LAWNDALE | Unverified - | - |
| 16-13-412-010-0000 | 2745 W POLK ST | Owned by City - | RT-4 | 28 EAST GARFIELD PARK | Unverified - | = |
| 16-14-202-030-0000 | 3344 W MONROE ST | Owned by City - | RM-5 | 28 EAST GARFIELD PARK | Unverified - | - |
| 16-15-132-019-0000 | 521 S KILBOURN AVE | Owned by City - | M1-2 | 28 WEST GARFIELD PARK | Unverified - | - |
| 16-15-222-017-0000 | 4115 W GLADYS AVE | Owned by City - | RT-4 | 28 WEST GARFIELD PARK | Unverified - | - |
| 16-15-207-041-0000 | 4010 W WILCOX ST | Owned by City - | RT-4 | 28 WEST GARFIELD PARK | Unverified - | - |
| 16-13-331-001-0000 | 1101 S MOZART ST | Owned by City - | RT-4 | 28 NORTH LAWNDALE | Unverified - | - |
| 16-13-404-021-0000 | 721 S CALIFORNIA AVE | Owned by City - | B3-2 | 28 EAST GARFIELD PARK | Unverified - | - |
| 16-13-303-039-0000 | 2812 W FLOURNOY ST | Owned by City - | RT-4 | 28 EAST GARFIELD PARK | Unverified - | - |
| 16-15-123-012-0000 | 4503 W GLADYS AVE | Owned by City - | RT-4 | 28 WEST GARFIELD PARK | Unverified - | - |
| 16-14-200-010-0000 | 3525 W MADISON ST | Owned by City - | B3-3 RT-4 | 28 EAST GARFIELD PARK | Unverified - Unverified - | - |
| 16-15-218-040-0000 17-19-213-016-0000 | 4110 W GLADYS AVE 1817 W HASTINGS ST | Owned by City - Owned by City - | PD 30 | 28 WEST GARFIELD PARK 28 NEAR WEST SIDE | Verified - | 4/30/1970 - |
| 17-19-213-010-0000 | 1801 W HASTINGS ST | Owned by City - | PD 30 | 28 NEAR WEST SIDE | Verified | 12/12/1986 - |
| 16-16-213-002-0000 | 5093 W JACKSON BLVD | Owned by City - | RT-4 | 28 AUSTIN | Verified | 12/27/2016 - |
| 16-10-103-021-0000 | 4603 W SUPERIOR ST | Owned by City - | | 28 AUSTIN | Unverified - | 12/27/2010 |
| 16-13-322-002-0000 | 2956 W FILLMORE ST | Owned by City - | RT-4 | 28 NORTH LAWNDALE | Partially Verified | 6/8/1976 - |
| 16-13-101-006-0000 | 3027 W MADISON ST | Owned by City - | B3-3 | 28 EAST GARFIELD PARK | Unverified - | -, -, |
| 16-14-202-031-0000 | 3340 W MONROE ST | Owned by City - | RM-5 | 28 EAST GARFIELD PARK | Partially Verified | 3/1/1973 - |
| 16-15-205-043-0000 | 4202 W WILCOX ST | Owned by City - | RT-4 | 28 WEST GARFIELD PARK | Unverified - | - |
| 16-13-107-025-0000 | 3115 W MONROE ST | Owned by City - | RM-5 | 28 EAST GARFIELD PARK | Partially Verified | 8/14/1987 - |
| 16-15-206-023-0000 | 4101 W MONROE ST | Owned by City - | RT-4 | 28 WEST GARFIELD PARK | Partially Verified | 5/19/1999 - |
| 16-15-132-010-0000 | 4435 W CONGRESS PKWY | Owned by City - | RT-4 | 28 WEST GARFIELD PARK | Partially Verified | 1/24/1975 - |
| 16-15-201-035-0000 | 4212 W MONROE ST | Owned by City - | RT-4 | 28 WEST GARFIELD PARK | Unverified - | - |
| 16-10-104-002-0000 | 653 N CICERO AVE | Owned by City - | | 28 AUSTIN | Unverified - | - |
| 16-14-206-001-0000 | 3361 W MONROE ST | Owned by City - | RM-5 | 28 EAST GARFIELD PARK | Partially Verified | 3/17/1988 - |
| 16-13-107-051-0000 | 3102 W FIFTH AVE | Owned by City - | C1-3 | 28 EAST GARFIELD PARK | Partially Verified | 8/22/1977 - |
| 16-15-210-041-0000 | 4108 W ADAMS ST | Owned by City - | RT-4 | 28 WEST GARFIELD PARK | Unverified - | |
| 16-13-129-036-0000 16-15-220-044-0000 | 3124 W HARRISON ST 4334 W VAN BUREN ST | Owned by City - | B3-3 RT-4 | 28 EAST GARFIELD PARK 28 WEST GARFIELD PARK | Partially Verified | 6/30/1971 - 2/9/1977 - |
| 16-13-404-023-0000 | 725 S CALIFORNIA AVE | Owned by City - Owned by City - | B3-2 | 28 EAST GARFIELD PARK | Partially Verified Partially Verified | 4/23/1987 - |
| 16-09-411-020-0000 | 224 N LA CROSSE AVE | Owned by City - | RT-4 | 28 AUSTIN | Unverified - | 4/23/1987 |
| 16-09-313-022-0000 | 145 N LATROBE AVE | Owned by City - | RS-3 | 28 AUSTIN | Partially Verified - | |
| 16-13-129-025-0000 | 3154 W HARRISON ST | Owned by City - | C1-3 | 28 EAST GARFIELD PARK | Partially Verified | 6/30/1971 - |
| 16-09-323-035-0000 | 5250 W MADISON ST | Owned by City - | B3-2 | 28 AUSTIN | Partially Verified - | -,,,- |
| 17-19-205-023-0000 | 1230 S WOOD ST | Owned by City - | PD 30 | 28 NEAR WEST SIDE | Partially Verified - | - |
| 17-19-100-004-0000 | 2347 W ROOSEVELT RD | Owned by City - | C1-2 | 28 NEAR WEST SIDE | Unverified - | - |
| 16-10-322-008-0000 | 4439 W MAYPOLE AVE | Owned by City - | RT-4 | 28 WEST GARFIELD PARK | Unverified - | = |
| 16-13-327-035-0000 | 3018 W ROOSEVELT RD | Owned by City - | C1-3 | 28 NORTH LAWNDALE | Partially Verified | 5/8/1973 - |
| 16-15-216-019-0000 | 4307 W JACKSON BLVD | Owned by City - | RT-4 | 28 WEST GARFIELD PARK | Partially Verified | 4/10/1980 - |
| 16-13-129-048-0000 | 3156 W HARRISON ST | Owned by City - | | 28 EAST GARFIELD PARK | Partially Verified | 6/30/1971 - |
| 16-14-228-023-0000 | 3256 W CONGRESS PKWY | Owned by City - | RM-5 | 28 EAST GARFIELD PARK | Unverified - | = |
| 16-13-129-046-0000 | 3158 W HARRISON ST | Owned by City - | C1-3 | 28 EAST GARFIELD PARK | Partially Verified | 6/30/1971 - |
| 16-15-215-036-0000 | 4026 W JACKSON BLVD | Owned by City - | RT-4 | 28 WEST GARFIELD PARK | Partially Verified | 11/14/1989 - |
| 16-15-120-009-0000 | 4437 W JACKSON BLVD | Owned by City - | RT-4 | 28 WEST GARFIELD PARK | Partially Verified | 12/23/1987 - |
| 16-14-113-012-0000 | 3852 W CONGRESS PKWY | Owned by City - | RM-5 RT-4 | 28 WEST GARFIELD PARK 28 EAST GARFIELD PARK | Partially Verified Partially Verified | 6/8/1987 - |
| 16-13-404-006-0000 | | | | | | 3/28/1978 - |
| 17-10-205-042 0000 | 2743 W FLOURNOY ST | Owned by City - | | | | ., ., . |
| 17-19-205-042-0000 16-15-222-005-0000 | 1822 W 13TH ST 4147 W GLADYS AVE | Owned by City - Owned by City - | PD 30 RT-4 | 28 NEAR WEST SIDE 28 WEST GARFIELD PARK | Partially Verified - Partially Verified | 3/6/1986 - |

| 6-09-315-006-0000 | 143 N PINE AVE | Owned by City - | RT-4 | 28 AUSTIN | Unverified - | - |
|---------------------------------------------------------------------------------------------|------------------------------------------|------------------------------------|----------------|------------------------------------------------|----------------------------------------------------------------|-------------------------------------------|
| 6-09-411-021-0000 | 222 N LA CROSSE AVE | Owned by City - | RT-4 | 28 AUSTIN | Unverified - | - |
| 6-13-315-048-0000 | 820 S CALIFORNIA AVE | Owned by City - | B3-2 | 28 EAST GARFIELD PARK | Partially Verified | 7/31/1978 - |
| 6-13-129-030-0000 6-09-317-010-0000 | 3140 W HARRISON ST | Owned by City - | B3-3 | 28 EAST GARFIELD PARK 28 AUSTIN | Partially Verified | 6/30/1971 - |
| 5-15-215-032-0000 | 127 N LONG AVE 4038 W JACKSON BLVD | Owned by City - Owned by City - | RS-3 RT-4 | 28 WEST GARFIELD PARK | Unverified - Unverified - | - |
| 5-13-129-041-0000 | 3110 W HARRISON ST | Owned by City - | B3-3 | 28 EAST GARFIELD PARK | Partially Verified | 6/30/1971 - |
| -13-400-028-0000 | 2705 W HARRISON ST | Owned by City - | M1-2 | 28 EAST GARFIELD PARK | Partially Verified | 11/14/1989 - |
| 5-15-200-009-0000 | 4329 W MADISON ST | Owned by City - | B3-2 | 28 WEST GARFIELD PARK | Unverified - | |
| -15-110-025-0000 | 4500 W ADAMS ST | Owned by City - | RT-4 | 28 WEST GARFIELD PARK | Unverified - | - |
| -15-216-020-0000 | 4303 W JACKSON BLVD | Owned by City - | RT-4 | 28 WEST GARFIELD PARK | Unverified - | - |
| -14-106-004-0000 | 3947 W ADAMS ST | Owned by City - | RM-5 | 28 WEST GARFIELD PARK | Partially Verified | 4/20/1976 - |
| -13-404-028-0000 | 2736 W LEXINGTON ST | Owned by City - | RT-4 | 28 EAST GARFIELD PARK | Partially Verified | 2/26/1973 - |
| -14-120-009-0000 | 3611 W FIFTH AVE | Owned by City - | RS-3 | 28 EAST GARFIELD PARK | Unverified - | |
| -13-315-043-0000 | 808 S CALIFORNIA AVE | Owned by City - | B3-2 | 28 EAST GARFIELD PARK | Partially Verified | 7/30/1979 - |
| -13-408-010-0000 -13-114-007-0000 | 2745 W LEXINGTON ST 3051 W FIFTH AVE | Owned by City - Owned by City - | RT-4 C1-2 | 28 EAST GARFIELD PARK 28 EAST GARFIELD PARK | Partially Verified Partially Verified | 7/21/1980 - 11/9/1989 - |
| -14-228-021-0000 | 3260 W CONGRESS PKWY | Owned by City - | RM-5 | 28 EAST GARFIELD PARK | Partially Verified | 1/6/1990 - |
| -10-326-041-0000 | 4500 W WASHINGTON BLVD | Owned by City - | RT-4 | 28 WEST GARFIELD PARK | Partially Verified - | 1/0/1550 |
| -14-106-010-0000 | 3955 W ADAMS ST | Owned by City - | B3-2 | 28 WEST GARFIELD PARK | Partially Verified | 6/7/1979 - |
| -13-101-005-0000 | 3029 W MADISON ST | Owned by City - | B3-3 | 28 EAST GARFIELD PARK | Unverified - | - |
| -15-210-006-0000 | 4143 W WILCOX ST | Owned by City - | RT-4 | 28 WEST GARFIELD PARK | Unverified - | = |
| -15-219-023-0000 | 4052 W GLADYS AVE | Owned by City - | RT-4 | 28 WEST GARFIELD PARK | Partially Verified | 12/2/1974 - |
| -14-227-031-0000 | 3340 W CONGRESS PKWY | Owned by City - | RM-5 | 28 EAST GARFIELD PARK | Unverified - | - |
| -15-210-001-0000 | 4159 W WILCOX ST | Owned by City - | RT-4 | 28 WEST GARFIELD PARK | Unverified - | |
| -15-101-034-0000 | 4657 W MADISON ST | Owned by City - | B1-2 | 28 AUSTIN | Partially Verified | 5/24/1972 - |
| -13-129-049-0000 | 3150 W HARRISON ST | Owned by City - | C1-3 | 28 EAST GARFIELD PARK | Partially Verified | 6/30/1971 - |
| 15-207-023-0000 | 4001 W MONROE ST | Owned by City - | B3-2 | 28 WEST GARFIELD PARK 28 EAST GARFIELD PARK | Unverified - | 2/1/1072 |
| 13-113-028-0000 10-103-022-0000 | 210 S ALBANY AVE 4605 W SUPERIOR ST | Owned by City - Owned by City - | RT-4 M1-1 | 28 EAST GARFIELD PARK 28 AUSTIN | Partially Verified Unverified - | 3/1/1973 - |
| -10-103-022-0000 | 218 N KOLIN AVE | Owned by City - | RT-4 | 28 WEST GARFIELD PARK | Unverified - | - |
| -13-217-037-0000 | 2608 W GLADYS AVE | Owned by City - | M1-3 | 28 EAST GARFIELD PARK | Partially Verified | 6/25/1973 - |
| 09-408-018-0000 | 205 N LECLAIRE AVE | Owned by City - | RS-3 | 28 AUSTIN | Partially Verified - | -, -, |
| 15-128-015-0000 | 4522 W CONGRESS PKWY | Owned by City - | RT-4 | 28 WEST GARFIELD PARK | Unverified - | - |
| -13-129-028-0000 | 3146 W HARRISON ST | Owned by City - | B3-3 | 28 EAST GARFIELD PARK | Partially Verified | 6/30/1971 - |
| -15-223-006-0000 | 4043 W GLADYS AVE | Owned by City - | RT-4 | 28 WEST GARFIELD PARK | Unverified - | - |
| -13-107-043-0000 | 3120 W FIFTH AVE | Owned by City - | C1-3 | 28 EAST GARFIELD PARK | Partially Verified | 4/15/1976 - |
| -09-315-022-0000 | 148 N LOTUS AVE | Owned by City - | RS-3 | 28 AUSTIN | Unverified - | |
| -13-120-032-0000 | 3024 W VAN BUREN ST | Owned by City - | C1-3 | 28 EAST GARFIELD PARK | Partially Verified | 5/2/1978 - |
| -13-102-025-0000 | 16 S SACRAMENTO BLVD | Owned by City - | RT-4 | 28 EAST GARFIELD PARK | Partially Verified | 11/9/1989 - |
| -13-309-037-0000 -13-315-042-0000 | 3026 W POLK ST 804 S CALIFORNIA AVE | Owned by City - Owned by City - | RT-4 B3-2 | 28 EAST GARFIELD PARK 28 EAST GARFIELD PARK | Partially Verified Partially Verified | 10/17/1973 - 8/16/1972 - |
| -13-315-042-0000 | 3020 W ROOSEVELT RD | Owned by City - | C1-3 | 28 NORTH LAWNDALE | Partially Verified | 10/4/1972 - |
| 24-209-025-0000 | 1343 S TALMAN AVE | Owned by City - | RT-4 | 28 NORTH LAWNDALE | Partially Verified - | 10/4/15/2 - |
| 15-226-015-0000 | 4121 W VAN BUREN ST | Owned by City - | RT-4 | 28 WEST GARFIELD PARK | Partially Verified | 1/21/1970 - |
| -15-109-002-0000 | 217 S KILPATRICK AVE | Owned by City - | RS-3 | 28 AUSTIN | Partially Verified | 9/17/1986 - |
| 10-103-017-0000 | 4613 W SUPERIOR ST | Owned by City - | M1-1 | 28 AUSTIN | Unverified - | |
| -15-218-038-0000 | 4116 W GLADYS AVE | Owned by City - | RT-4 | 28 WEST GARFIELD PARK | Partially Verified | 7/9/2018 - |
| -15-206-040-0000 | 4114 W WILCOX ST | Owned by City - | RT-4 | 28 WEST GARFIELD PARK | Partially Verified | 10/11/1982 - |
| -24-205-045-0000 | 2427 W WASHBURNE AVE | Owned by City - | PMD 7 | 28 NEAR WEST SIDE | Partially Verified - | - |
| -13-315-001-0000 | 2859 W POLK ST | Owned by City - | RT-4 | 28 EAST GARFIELD PARK | Partially Verified | 1/20/1982 - |
| -15-131-018-0000 | 510 S KILBOURN AVE | Owned by City - | RT-4 | 28 WEST GARFIELD PARK | Partially Verified | 3/19/1987 - |
| 15-120-012-0000 | 4429 W JACKSON BLVD | Owned by City - | RT-4 | 28 WEST GARFIELD PARK | Partially Verified | 9/13/1979 - |
| -14-216-008-0000 | 3550 W VAN BUREN ST | Owned by City - | B3-3 | 28 EAST GARFIELD PARK | Partially Verified | 10/25/1979 - |
| -15-205-001-0000 -14-110-020-0000 | 4259 W MONROE ST 347 S PULASKI RD | Owned by City - Owned by City - | RT-4 B3-2 | 28 WEST GARFIELD PARK 28 WEST GARFIELD PARK | Partially Verified Unverified - | 1/20/1982 - |
| -15-216-035-0000 | 4324 W GLADYS AVE | Owned by City - | RT-4 | 28 WEST GARFIELD PARK | Partially Verified | 9/26/1973 - |
| -14-215-009-0000 | 3425 W FIFTH AVE | Owned by City - | B3-3 | 28 EAST GARFIELD PARK | Partially Verified | 6/4/1997 - |
| 13-408-013-0000 | 2737 W LEXINGTON ST | Owned by City - | RT-4 | 28 EAST GARFIELD PARK | Partially Verified | 3/9/1982 - |
| -15-219-031-0000 | 4032 W GLADYS AVE | Owned by City - | RT-4 | 28 WEST GARFIELD PARK | Partially Verified | 8/16/1969 - |
| -10-102-002-0000 | 721 N CICERO AVE | Owned by City - | C1-1 | 28 AUSTIN | Unverified - | - |
| 13-102-028-0000 | 22 S SACRAMENTO BLVD | Owned by City - | RT-4 | 28 EAST GARFIELD PARK | Partially Verified | 9/6/1968 - |
| -09-313-002-0000 | 229 N LATROBE AVE | Owned by City - | RS-3 | 28 AUSTIN | Unverified - | - |
| -13-129-027-0000 | 3148 W HARRISON ST | Owned by City - | B3-3 | 28 EAST GARFIELD PARK | Partially Verified | 6/30/1971 - |
| -16-211-021-0000 | 236 S CICERO AVE | Owned by City - | B3-2 | 28 AUSTIN | Unverified - | - |
| 13-305-023-0000 | 716 S SACRAMENTO BLVD | Owned by City - | RT-4 | 28 EAST GARFIELD PARK | Partially Verified | 1/29/1975 - |
| 13-302-028-0000 | 2922 W FLOURNOY ST | Owned by City - | RT-4 | 28 EAST GARFIELD PARK | Partially Verified | 7/27/1973 - |
| 13-107-019-0000 10-422-020-0000 | 3127 W MONROE ST 4312 W MADISON ST | Owned by City - Owned by City - | RM-5 B3-2 | 28 EAST GARFIELD PARK 28 WEST GARFIELD PARK | Partially Verified Unverified - | 10/24/1972 - |
| 10-422-020-0000 20-100-011-0000 | 1523 W ROOSEVELT RD | Owned by City - Owned by City - | B3-2 PD 896 | 28 WEST GARFIELD PARK 28 NEAR WEST SIDE | Partially Verified - | - |
| 13-323-026-0000 | 2840 W FILLMORE ST | Owned by City - | PD 896 RT-4 | 28 NORTH LAWNDALE | Partially Verified - | - |
| 13-129-031-0000 | 3138 W HARRISON ST | Owned by City - | B3-3 | 28 EAST GARFIELD PARK | Partially Verified | 6/30/1971 - |
| 16-205-024-0000 | 4835 W MONROE ST | Owned by City - | RS-3 | 28 AUSTIN | Unverified - | |
| 10-310-014-0000 | 4516 W FULTON ST | Owned by City - | M1-2 | 28 WEST GARFIELD PARK | Unverified - | = |
| 15-131-028-0000 | 4514 W HARRISON ST | Owned by City - | M1-2 | 28 WEST GARFIELD PARK | Partially Verified | 3/10/1978 - |
| 14-107-014-0000 | 3854 W JACKSON BLVD | Owned by City - | RM-5 | 28 WEST GARFIELD PARK | Partially Verified | 11/9/1989 - |
| 13-224-028-0000 | 2642 W VAN BUREN ST | Owned by City - | M1-3 | 28 EAST GARFIELD PARK | Partially Verified | 4/9/1975 - |
| 15-220-015-0000 | 4319 W GLADYS AVE | Owned by City - | RT-4 | 28 WEST GARFIELD PARK | Unverified - | = |
| 13-306-026-0000 | 2913 W FLOURNOY ST | Owned by City - | RT-4 | 28 EAST GARFIELD PARK | Partially Verified | 3/1/1973 - |
| 15-219-015-0000 | 4019 W JACKSON BLVD | Owned by City - | RT-4 | 28 WEST GARFIELD PARK | Partially Verified | 4/27/1975 - |
| 15-100-019-0000 10-102-031-0000 | 4752 W MONROE ST 4714 W HURON ST | Owned by City - Owned by City - | B3-2 RS-3 | 28 AUSTIN 28 AUSTIN | Partially Verified Unverified - | 4/22/2002 - |
| 13-107-048-0000 | 3108 W FIFTH AVE | Owned by City - | KS-3 C1-3 | 28 EAST GARFIELD PARK | Partially Verified | 2/17/1970 - |
| 10-310-016-0000 | 4510 W FULTON ST | Owned by City - | RT-4 | 28 WEST GARFIELD PARK | Partially Verified - | |
| 15-225-005-0000 | 4249 W VAN BUREN ST | Owned by City - | RT-4 | 28 WEST GARFIELD PARK | Unverified - | - |
| 13-307-010-0000 | 2835 W FLOURNOY ST | Owned by City - | RT-4 | 28 EAST GARFIELD PARK | Partially Verified | 9/13/1977 - |
| 13-101-024-0000 | 18 S WHIPPLE ST | Owned by City - | RT-4 | 28 EAST GARFIELD PARK | Partially Verified | 3/6/1986 - |
| 13-101-016-0000 | 33 S ALBANY AVE | Owned by City - | RT-4 | 28 EAST GARFIELD PARK | Partially Verified | 7/14/1975 - |
| 13-306-027-0000 | 2911 W FLOURNOY ST | Owned by City - | RT-4 | 28 EAST GARFIELD PARK | Partially Verified | 6/11/1980 - |
| 20-108-005-0000 | 1311 S ASHLAND AVE | Owned by City - | PD 896 | 28 NEAR WEST SIDE | Partially Verified - | |
| 15-206-007-0000 | 4143 W MONROE ST | Owned by City - | RT-4 | 28 WEST GARFIELD PARK | Partially Verified | 6/7/1976 - |
| 13-306-024-0000 | 2929 W FLOURNOY ST | Owned by City - | RT-4 | 28 EAST GARFIELD PARK | Partially Verified | 1/27/1976 - |
| 10-102-015-0000 | 4721 W SUPERIOR ST | Owned by City - | RS-3 | 28 AUSTIN | Unverified - | - |
| | 1326 S HEATH AVE | Owned by City - | RS-3 RT-4 | 28 NEAR WEST SIDE | Partially Verified - | - 3/18/1981 - |
| 19-109-026-0000 | 4055 W MONROE ST | Owned by City - Owned by City - | R1-4 B3-2 | 28 WEST GARFIELD PARK 28 EAST GARFIELD PARK | Partially Verified Partially Verified | 3/18/1981 - 7/21/1980 - |
| 19-109-026-0000 15-207-001-0000 | | | B3-2 RT-4 | 28 WEST GARFIELD PARK | Partially Verified | 7/21/1980 - 8/22/1977 - |
| -19-109-026-0000 -15-207-001-0000 -13-315-047-0000 | 818 S CALIFORNIA AVE 4102 W WILCOX ST | Owned by City | | | rardany vermeu | 0/22/13// |
| .19-109-026-0000 .15-207-001-0000 .13-315-047-0000 .15-206-045-0000 | 4102 W WILCOX ST | Owned by City - Owned by City - | | | Partially Verified | 6/7/1076 - |
| 19-109-026-0000 15-207-001-0000 13-315-047-0000 15-206-045-0000 13-326-012-0000 | 4102 W WILCOX ST 1131 S ALBANY AVE | Owned by City - | RT-4 | 28 NORTH LAWNDALE | Partially Verified Partially Verified | 6/7/1976 - 7/31/1978 - |
| 19-109-026-0000 15-207-001-0000 13-315-047-0000 | 4102 W WILCOX ST | | | | Partially Verified Partially Verified Partially Verified | 6/7/1976 - 7/31/1978 - 11/14/1989 - |

| 16-15-222-035-0000 | 4126 W VAN BUREN ST | Owned by City - | RT-4 | 28 WEST GARFIELD PARK | Partially Verified | 6/30/1972 - |
|---------------------------------------------------------------------------------------------------------------------------------------------------------------------------------------------------------------------------------------------------------------------------------------------------------------------------------------------------------------------------------------------------------------------------------------------------------------------------------------------------------------------------------------------------------------------------------------------------------------------------------------|-----------------------------------------------------------------------------------------------------------------------------------------------------------------------------------------------------------------------------------------------------------------------------------------------------------------------------------------------------------------------------------------------------------------------------------------------------------------------------------------------------------------------------------------------------------------------------------------------------------------------------------------------------------------------------------------------|-----------------------------------------------------------------------------------------------------------------------------------------------------------------------------------------------------------------------------------------------------------------------------------------------------------------------------------------------------------------------------------------------------------------------------------------------------------------------------------------------------------------------------------------------------------------------------------------------------------------------------------------------------------------------------------------------------------------------------------------------------------------------------------------------------------------------------------------------------------------------------------------------------|--------------------------------------------------------------------------------------------------------------------------------------------------------------------------------------------------------------------------------------------|--------------------------------------------------------------------------------------------------------------------------------------------------------------------------------------------------------------------------------------------------------------------------------------------------------------------------------------------------------------------------------------------------------------------------------------------------------------------------------------------------------------------------------------------------------------------------------------------------------------------------------------------------------------------------------------------------------------------------------------------------------------------------------------------------------------------------------------------------------------------------------------------------------------------------------------------------------------------------------------------------------------------------------------------------------------------------------------------------------------------------------------------------------------------------------------------------------------------------------------------------------------------------------------------------------------------------------------------------------------------------------------------------------------------------------------------------------------------------------------------------------------------------------------------------------------------------------------------------------------------------------------------------------------------------------------------------------------------------------------------------------------------------------------------------------------------------------------------------------------------------------------------------------------------------------------------------------------------------------------------------------------------------------------------------------------------------------------------------------------------------------|-------------------------------------------------------------------------------------------------------------------------------------------------------------------------------------------------------------------------------------------------------------------------------------------------------------------------------------------------------------------------------------------------------------------------------------------------------------------------------------------------------------------------------------------------------------------------------------------------------------------------------------------------------------------------------------------------------------------------------------------------------------------------------------------------------------------------------------|-------------------------------------------------------------------------------------------------------------------------------------------------------------------------------------------------------|
| 16-14-216-017-0000 | 3511 W FIFTH AVE | Owned by City - | B3-3 | 28 EAST GARFIELD PARK | Partially Verified | 4/12/1976 - |
| 16-13-307-041-0000 | 2816 W LEXINGTON ST | Owned by City - | RT-4 | 28 EAST GARFIELD PARK | Partially Verified | 9/5/1979 - |
| 16-14-106-013-0000 | 3950 W JACKSON BLVD | Owned by City - | RM-5 | 28 WEST GARFIELD PARK | Partially Verified | 2/1/1982 - |
| 16-13-114-023-0000 | 130 S WHIPPLE ST | Owned by City - | RT-4 | 28 EAST GARFIELD PARK | Partially Verified | 9/26/1969 - |
| 16-13-330-023-0000 | 2848 W ROOSEVELT RD | Owned by City - | C1-3 | 28 NORTH LAWNDALE | Partially Verified | 10/14/1986 - |
| 16-14-110-002-0000 | 3949 W GLADYS AVE | Owned by City - | RM-5 | 28 WEST GARFIELD PARK | Partially Verified | 7/27/1973 - |
| 16-10-412-018-0000 | 216 N KOLIN AVE | Owned by City - | RT-4 | 28 WEST GARFIELD PARK | Unverified - | - |
| 16-15-111-024-0000 | 4456 W ADAMS ST | Owned by City - | RT-4 | 28 WEST GARFIELD PARK | Partially Verified | 6/30/1976 - |
| 16-10-330-007-0000 | 4533 W WASHINGTON BLVD | Owned by City - | RT-4 | 28 WEST GARFIELD PARK | Partially Verified - | - |
| 16-09-229-036-0000 | 444 N CICERO AVE | Owned by City - | C1-1 | 28 AUSTIN | Unverified - | - |
| 16-15-222-004-0000 | 4149 W GLADYS AVE | Owned by City - | RT-4 | 28 WEST GARFIELD PARK | Partially Verified | 9/20/1973 - |
| 16-10-316-016-0000 | 4501 W FULTON ST | Owned by City - | M1-2 | 28 WEST GARFIELD PARK | Unverified - | - |
| 16-15-223-016-0000 | 4019 W GLADYS AVE | Owned by City - | RT-4 | 28 WEST GARFIELD PARK | Partially Verified | 5/27/1975 - |
| 16-15-207-005-0000 | 4045 W MONROE ST | Owned by City - | RT-4 | 28 WEST GARFIELD PARK | Unverified - | - |
| 16-13-129-026-0000 | 3150 W HARRISON ST | Owned by City - | C1-3 | 28 EAST GARFIELD PARK | Partially Verified | 6/30/1971 - |
| 16-14-201-001-0000 | 3453 W MADISON ST | Owned by City - | C1-3 | 28 EAST GARFIELD PARK | Partially Verified | 8/28/1972 - |
| 16-10-315-002-0000 | 4654 W MAYPOLE AVE | Owned by City - | M1-2 | 28 AUSTIN | Unverified - | -,, |
| 16-24-209-024-0000 | 1341 S TALMAN AVE | Owned by City - | RT-4 | 28 NORTH LAWNDALE | Partially Verified - | |
| 16-15-127-009-0000 | 410 S KOLMAR AVE | Owned by City - | M1-2 | 28 AUSTIN | Partially Verified | 9/2/1986 - |
| | | | C1-3 | 28 EAST GARFIELD PARK | | |
| 16-13-107-057-0000 | 3068 W FIFTH AVE 4258 W VAN BUREN ST | Owned by City - Owned by City - | RT-4 | 28 WEST GARFIELD PARK | Partially Verified Unverified - | 4/10/1975 - |
| 16-15-221-022-0000 | | | | | | 6/20/4074 |
| 16-13-129-032-0000 | 3134 W HARRISON ST | Owned by City - | B3-3 | 28 EAST GARFIELD PARK | Partially Verified | 6/30/1971 - |
| 16-10-301-005-0000 | 4746 W LAKE ST | Owned by City - | PMD 9 | 28 AUSTIN | Partially Verified - | |
| 16-13-107-041-0000 | 3124 W FIFTH AVE | Owned by City - | C1-3 | 28 EAST GARFIELD PARK | Partially Verified | 8/23/1977 - |
| 16-15-210-004-0000 | 4151 W WILCOX ST | Owned by City - | RT-4 | 28 WEST GARFIELD PARK | Unverified - | - |
| 16-15-223-040-0000 | 4010 W VAN BUREN ST | Owned by City - | RT-4 | 28 WEST GARFIELD PARK | Partially Verified | 6/12/1975 - |
| 16-10-408-013-0000 | 4350 W MAYPOLE AVE | Owned by City - | RT-4 | 28 WEST GARFIELD PARK | Unverified - | - |
| 16-15-224-027-0000 | 4342 W CONGRESS PKWY | Owned by City - | RT-4 | 28 WEST GARFIELD PARK | Unverified - | - |
| 16-15-218-034-0000 | 4124 W GLADYS AVE | Owned by City - | RT-4 | 28 WEST GARFIELD PARK | Partially Verified | 10/12/1982 - |
| 16-13-327-011-0000 | 1127 S WHIPPLE ST | Owned by City - | RT-4 | 28 NORTH LAWNDALE | Partially Verified | 10/22/1974 - |
| 16-15-223-005-0000 | 4047 W GLADYS AVE | Owned by City - | RT-4 | 28 WEST GARFIELD PARK | Unverified - | - |
| 16-15-227-016-0000 | 4021 W VAN BUREN ST | Owned by City - | RT-4 | 28 WEST GARFIELD PARK | Partially Verified | 5/26/1977 - |
| 16-15-222-047-0000 | 4158 W VAN BUREN ST | Owned by City - | RT-4 | 28 WEST GARFIELD PARK | Partially Verified | 11/9/1989 - |
| 16-13-326-025-0000 | 1120 S WHIPPLE ST | Owned by City - | RT-4 | 28 NORTH LAWNDALE | Partially Verified | 3/1/1973 - |
| 16-15-218-009-0000 | 4135 W JACKSON BLVD | Owned by City - | RT-4 | 28 WEST GARFIELD PARK | Partially Verified | 7/30/1979 - |
| 16-14-219-009-0000 | 319 S HOMAN AVE | Owned by City - | RM-5 | 28 EAST GARFIELD PARK | Partially Verified | 9/27/1971 - |
| 16-14-105-002-0000 | 3849 W WILCOX ST | Owned by City - | RM-5 | 28 WEST GARFIELD PARK | Partially Verified | 9/13/1979 - |
| | | | | | , | |
| 16-13-302-013-0000 | 2919 W HARRISON ST | Owned by City - | C1-2 | 28 EAST GARFIELD PARK | Partially Verified | 5/21/1985 - |
| 16-24-209-021-0000 | 1337 S TALMAN AVE | Owned by City - | RT-4 | 28 NORTH LAWNDALE | Partially Verified - | - |
| 16-14-112-005-0000 | 3941 W VAN BUREN ST | Owned by City - | RM-5 | 28 WEST GARFIELD PARK | Unverified - | - |
| 16-10-106-012-0000 | 4729 W ERIE ST | Owned by City - | RS-3 | 28 AUSTIN | Unverified - | - |
| 16-15-219-010-0000 | 4031 W JACKSON BLVD | Owned by City - | RT-4 | 28 WEST GARFIELD PARK | Unverified - | - |
| 16-13-113-011-0000 | 3101 W FIFTH AVE | Owned by City - | C1-3 | 28 EAST GARFIELD PARK | Partially Verified | 10/27/1976 - |
| 16-13-326-031-0000 | 1136 S WHIPPLE ST | Owned by City - | RT-4 | 28 NORTH LAWNDALE | Partially Verified | 3/1/1973 - |
| 16-13-112-026-0000 | 3142 W JACKSON BLVD | Owned by City - | RM-5 | 28 EAST GARFIELD PARK | Partially Verified | 7/21/1980 - |
| 16-15-100-017-0000 | 27 S CICERO AVE | Owned by City - | B3-2 | 28 AUSTIN | Partially Verified | 3/15/1991 - |
| 16-10-323-023-0000 | 218 N KOSTNER AVE | Owned by City - | RT-4 | 28 WEST GARFIELD PARK | Partially Verified - | - |
| 16-13-408-009-0000 | 755 S CALIFORNIA AVE | Owned by City - | B3-2 | 28 EAST GARFIELD PARK | Partially Verified | 10/22/1973 - |
| 16-10-102-012-0000 | 4729 W SUPERIOR ST | Owned by City - | RS-3 | 28 AUSTIN | Unverified - | -, , |
| 16-14-106-024-0000 | 3920 W JACKSON BLVD | Owned by City - | RM-5 | 28 WEST GARFIELD PARK | Partially Verified | 9/29/1981 - |
| 17-19-109-012-0000 | 1327 S CLAREMONT AVE | Owned by City - | RS-3 | 28 NEAR WEST SIDE | Partially Verified - | 3/23/1301 |
| 16-09-323-034-0000 | 5248 W MADISON ST | Owned by City - | B3-2 | 28 AUSTIN | Partially Verified - | |
| | | | RS-3 | | | - |
| 16-10-106-014-0000 | 4723 W ERIE ST | | | 28 AUSTIN | Unverified - | |
| 16-14-105-025-0000 | 3824 W ADAMS ST | Owned by City - | RM-5 | 28 WEST GARFIELD PARK | Partially Verified | 11/9/1990 - |
| 16-14-200-011-0000 | 3517 W MADISON ST | Owned by City - | B3-3 | 28 EAST GARFIELD PARK | Unverified - | |
| 16-14-216-029-0000 | 3524 W VAN BUREN ST | Owned by City - | RM-5 | 28 EAST GARFIELD PARK | Partially Verified | 7/11/1979 - |
| 16-15-220-032-0000 | 4330 W VAN BUREN ST | Owned by City - | RT-4 | 28 WEST GARFIELD PARK | Unverified - | - |
| 16-13-129-034-0000 | 3130 W HARRISON ST | Owned by City - | B3-3 | 28 EAST GARFIELD PARK | Partially Verified | 6/30/1971 - |
| 16-15-205-046-0000 | 4201 W MONROE ST | Owned by City - | RT-4 | 28 WEST GARFIELD PARK | Unverified - | - |
| 16-13-327-001-0000 | 1101 S WHIPPLE ST | Owned by City - | RT-4 | 28 NORTH LAWNDALE | Partially Verified | 4/1/1969 - |
| 16-15-106-024-0000 | 4538 W WILCOX ST | Owned by City - | M1-2 | 28 WEST GARFIELD PARK | Unverified - | - |
| 16-09-403-004-0000 | 333 N LARAMIE AVE | Owned by City - | C1-3 | 28 AUSTIN | Unverified - | - |
| 16-09-424-003-0000 | 4849 W WEST END AVE | Owned by City - | RT-4 | 28 AUSTIN | Unverified - | - |
| 16-13-311-044-0000 | 758 S CALIFORNIA AVE | Owned by City - | B3-2 | 28 EAST GARFIELD PARK | Partially Verified | 7/27/1973 - |
| 16-13-107-015-0000 | 3135 W MONROE ST | Owned by City - | RM-5 | 28 EAST GARFIELD PARK | Partially Verified | 2/28/1978 - |
| 16-14-216-013-0000 | 3525 W FIFTH AVE | Owned by City - | B3-3 | 28 EAST GARFIELD PARK | Partially Verified | 4/29/1969 - |
| 16-15-218-035-0000 | 4122 W GLADYS AVE | Owned by City - | RT-4 | 28 WEST GARFIELD PARK | Partially Verified | 3/24/1982 - |
| 16-13-306-017-0000 | 2941 W FLOURNOY ST | Owned by City - | RT-4 | LO WEST GAMMIELD TANK | Partially Verified | 9/16/1987 - |
| 16-13-107-056-0000 | 3070 W FIFTH AVE | , , | | 28 EAST GARFIELD DARK | | |
| | | | C1 2 | 28 EAST GARFIELD PARK | | |
| | | Owned by City - | C1-3 RT-4 | 28 EAST GARFIELD PARK | Partially Verified | 4/10/1975 - |
| 16-15-206-006-0000 | 4145 W MONROE ST | Owned by City - | RT-4 | 28 EAST GARFIELD PARK 28 WEST GARFIELD PARK | Partially Verified Partially Verified | 4/10/1975 - 1/9/1987 - |
| 16-15-217-014-0000 | 4145 W MONROE ST 4223 W JACKSON BLVD | Owned by City - Owned by City - | RT-4 RT-4 | 28 EAST GARFIELD PARK 28 WEST GARFIELD PARK 28 WEST GARFIELD PARK | Partially Verified Partially Verified Partially Verified | 4/10/1975 - 1/9/1987 - 12/29/1975 - |
| 16-15-217-014-0000 16-15-214-013-0000 | 4145 W MONROE ST 4223 W JACKSON BLVD 4127 W ADAMS ST | Owned by City - Owned by City - Owned by City - | RT-4 RT-4 RT-4 | 28 EAST GARFIELD PARK 28 WEST GARFIELD PARK 28 WEST GARFIELD PARK 28 WEST GARFIELD PARK | Partially Verified Partially Verified Partially Verified Partially Verified | 4/10/1975 - 1/9/1987 - 12/29/1975 - 1/20/1977 - |
| 16-15-217-014-0000 16-15-214-013-0000 16-13-404-026-0000 | 4145 W MONROE ST 4223 W JACKSON BLVD 4127 W ADAMS ST 2740 W LEXINGTON ST | Owned by City - Owned by City - Owned by City - Owned by City - | RT-4 RT-4 RT-4 RT-4 | 28 EAST GARFIELD PARK 28 WEST GARFIELD PARK 28 WEST GARFIELD PARK 28 WEST GARFIELD PARK 28 EAST GARFIELD PARK | Partially Verified Partially Verified Partially Verified Partially Verified Partially Verified Partially Verified | 4/10/1975 - 1/9/1987 - 12/29/1975 - |
| 16-15-217-014-0000 16-15-214-013-0000 16-13-404-026-0000 16-15-218-010-0000 | 4145 W MONROE ST 4223 W JACKSON BLVD 4127 W ADAMS ST 2740 W LEXINGTON ST 4131 W JACKSON BLVD | Owned by City - | RT-4 RT-4 RT-4 RT-4 RT-4 | 28 EAST GARFIELD PARK 28 WEST GARFIELD PARK 28 WEST GARFIELD PARK 28 WEST GARFIELD PARK 28 EAST GARFIELD PARK 28 WEST GARFIELD PARK | Partially Verified Partially Verified Partially Verified Partially Verified Partially Verified Unverified | 4/10/1975 - 1/9/1987 - 12/29/1975 - 1/20/1977 - 5/18/1972 - |
| 16-15-217-014-0000 16-15-214-013-0000 16-13-404-026-0000 16-15-218-010-0000 16-13-129-037-0000 | 4145 W MONROE ST 4223 W JACKSON BLVD 4127 W ADAMS ST 2740 W LEXINGTON ST 4131 W JACKSON BLVD 3122 W HARRISON ST | Owned by City - | RT-4 RT-4 RT-4 RT-4 RT-4 B3-3 | 28 EAST GARFIELD PARK 28 WEST GARFIELD PARK 28 WEST GARFIELD PARK 28 WEST GARFIELD PARK 28 EAST GARFIELD PARK 28 WEST GARFIELD PARK 28 WEST GARFIELD PARK 28 EAST GARFIELD PARK | Partially Verified Partially Verified Partially Verified Partially Verified Partially Verified Unverified Partially Verified | 4/10/1975 - 1/9/1987 - 12/29/1975 - 1/20/1977 - |
| 16-15-217-014-0000 16-15-214-013-0000 16-13-404-026-0000 16-15-218-010-0000 16-13-129-037-0000 16-15-107-043-0000 | 4145 W MONROE ST 4223 W JACKSON BLVD 4127 W ADAMS ST 2740 W LEXINGTON ST 4131 W JACKSON BLVD 3122 W HARRISON ST 4406 W WILCOX ST | Owned by City - | RT-4 RT-4 RT-4 RT-4 RT-4 B3-3 RT-4 | 28 EAST GARFIELD PARK 28 WEST GARFIELD PARK 28 WEST GARFIELD PARK 28 WEST GARFIELD PARK 28 EAST GARFIELD PARK 28 WEST GARFIELD PARK 28 EAST GARFIELD PARK 28 EAST GARFIELD PARK 28 WEST GARFIELD PARK | Partially Verified Partially Verified Partially Verified Partially Verified Partially Verified Unverified - Partially Verified Unverified - Unverified | 4/10/1975 - 1/9/1987 - 12/29/1975 - 1/20/1977 - 5/18/1972 - |
| 16-15-217-014-0000 16-15-214-013-0000 16-13-404-026-0000 16-15-218-010-0000 16-13-129-037-0000 16-13-129-037-0000 16-15-25-025-0000 | 4145 W MONROE ST 4223 W JACKSON BLVD 4127 W ADAMS ST 2740 W LEXINGTON ST 4131 W JACKSON BLVD 3122 W HARRISON ST 4406 W WILCOX ST 4258 W CONGRESS PKWY | Owned by City - | RT-4 RT-4 RT-4 RT-4 RT-4 B3-3 RT-4 RT-4 | 28 EAST GARFIELD PARK 28 WEST GARFIELD PARK 28 WEST GARFIELD PARK 28 WEST GARFIELD PARK 28 EAST GARFIELD PARK 28 WEST GARFIELD PARK 28 EAST GARFIELD PARK 28 WEST GARFIELD PARK 28 WEST GARFIELD PARK 28 WEST GARFIELD PARK | Partially Verified Partially Verified Partially Verified Partially Verified Partially Verified Unverified Partially Verified Unverified Unverified Unverified Unverified Unverified - | 4/10/1975 - 1/9/1987 - 12/29/1975 - 1/20/1977 - 5/18/1972 - |
| 16-15-217-014-0000 16-15-214-013-0000 16-13-404-026-0000 16-15-218-010-0000 16-13-129-037-0000 16-15-107-043-0000 | 4145 W MONROE ST 4223 W JACKSON BLVD 4127 W ADAMS ST 2740 W LEXINGTON ST 4131 W JACKSON BLVD 3122 W HARRISON ST 4406 W WILCOX ST | Owned by City - | RT-4 RT-4 RT-4 RT-4 RT-4 B3-3 RT-4 | 28 EAST GARFIELD PARK 28 WEST GARFIELD PARK 28 WEST GARFIELD PARK 28 WEST GARFIELD PARK 28 EAST GARFIELD PARK 28 WEST GARFIELD PARK 28 EAST GARFIELD PARK 28 EAST GARFIELD PARK 28 WEST GARFIELD PARK | Partially Verified Partially Verified Partially Verified Partially Verified Partially Verified Unverified - Partially Verified Unverified - Unverified | 4/10/1975 - 1/9/1987 - 12/29/1975 - 1/20/1977 - 5/18/1972 - |
| 16-15-217-014-0000 16-15-214-013-0000 16-13-404-026-0000 16-15-218-010-0000 16-13-129-037-0000 16-13-129-037-0000 16-15-25-025-0000 | 4145 W MONROE ST 4223 W JACKSON BLVD 4127 W ADAMS ST 2740 W LEXINGTON ST 4131 W JACKSON BLVD 3122 W HARRISON ST 4406 W WILCOX ST 4258 W CONGRESS PKWY | Owned by City | RT-4 RT-4 RT-4 RT-4 RT-4 B3-3 RT-4 RT-4 | 28 EAST GARFIELD PARK 28 WEST GARFIELD PARK 28 WEST GARFIELD PARK 28 WEST GARFIELD PARK 28 EAST GARFIELD PARK 28 WEST GARFIELD PARK 28 EAST GARFIELD PARK 28 WEST GARFIELD PARK 28 WEST GARFIELD PARK 28 WEST GARFIELD PARK | Partially Verified Partially Verified Partially Verified Partially Verified Partially Verified Unverified Partially Verified Unverified Unverified Unverified Unverified Unverified - | 4/10/1975 - 1/9/1987 - 12/29/1975 - 1/20/1977 - 5/18/1972 - |
| 16-15-217-014-0000 16-15-214-013-0000 16-13-404-026-0000 16-13-129-037-0000 16-13-129-037-0000 16-15-107-043-0000 16-15-225-025-0000 16-09-313-003-0000 | 4145 W MONROE ST 4223 W JACKSON BLVD 4127 W ADAMS ST 2740 W LEXINGTON ST 4131 W JACKSON BLVD 3122 W HARRISON ST 4406 W WILCOX ST 4258 W CONGRESS PKWY 225 N LATROBE AVE | Owned by City - | RT-4 RT-4 RT-4 RT-4 RT-4 B3-3 RT-4 RT-4 RS-3 | 28 EAST GARFIELD PARK 28 WEST GARFIELD PARK 28 WEST GARFIELD PARK 28 WEST GARFIELD PARK 28 EAST GARFIELD PARK 28 WEST GARFIELD PARK 28 AUSTIN | Partially Verified Partially Verified Partially Verified Partially Verified Partially Verified Unverified Partially Verified Unverified Unverified Unverified Unverified Unverified Unverified Unverified Unverified | 4/10/1975 - 1/9/1987 - 12/29/1975 - 1/20/1977 - 5/18/1972 - |
| 16-15-217-014-0000 16-15-214-013-0000 16-15-214-013-0000 16-13-218-010-0000 16-13-129-037-0000 16-13-129-037-0000 16-15-225-025-0000 16-09-313-003-00000 16-09-323-303-00000 16-10-328-019-0000 | 4145 W MONROE ST 4223 W JACKSON BIVD 4127 W ADAMS ST 2740 W LEXINGTON ST 4131 W JACKSON BIVD 3122 W HARRISON ST 4406 W WILCOX ST 4258 W CONGRESS PKWY 225 N LATROBE AVE 18 N LATROBE AVE | Owned by City | RT-4 RT-4 RT-4 RT-4 RT-4 B3-3 RT-4 RT-4 RS-3 RS-3 | 28 EAST GARFIELD PARK 28 WEST GARFIELD PARK 28 WEST GARFIELD PARK 28 WEST GARFIELD PARK 28 EAST GARFIELD PARK 28 WEST GARFIELD PARK 28 EAST GARFIELD PARK 28 WEST GARFIELD PARK 28 WEST GARFIELD PARK 28 WEST GARFIELD PARK 28 WEST GARFIELD PARK 28 AUSTIN 28 AUSTIN | Partially Verified Partially Verified Partially Verified Partially Verified Partially Verified Unverified | 4/10/1975 - 1/9/1987 - 1/9/1987 - 1/2/9/1975 - 1/20/1977 - 5/18/1972 - 6/30/1971 |
| 16-15-217-014-0000 16-13-214-013-0000 16-13-404-026-0000 16-15-218-010-0000 16-13-129-037-0000 16-15-107-043-0000 16-15-225-025-0000 16-09-313-003-0000 16-09-323-030-0000 | 4145 W MONROE ST 4223 W JACKSON BLVD 4127 W ADAMS ST 2740 W LEXINGTON ST 4131 W JACKSON BLVD 3122 W HARRISON ST 4406 W WILCOX ST 4258 W CONGRESS PKWY 225 N LATROBE AVE 18 N LATROBE AVE 4742 W MADISON ST | Owned by City - | RT-4 RT-4 RT-4 RT-4 RT-4 B3-3 RT-4 RT-4 RS-3 RS-3 B3-2 | 28 EAST GARFIELD PARK 28 WEST GARFIELD PARK 28 WEST GARFIELD PARK 28 WEST GARFIELD PARK 28 EAST GARFIELD PARK 28 WEST GARFIELD PARK 28 AUSTIN 28 AUSTIN 28 AUSTIN | Partially Verified Partially Verified Partially Verified Partially Verified Partially Verified Unverified | 4/10/1975 - 1/9/1987 - 12/29/1975 - 1/20/1977 - 5/18/1972 - |
| 16-15-217-014-0000 16-15-214-013-0000 16-13-404-026-0000 16-15-218-010-0000 16-13-129-037-0000 16-15-107-043-0000 16-15-225-025-0000 16-09-313-003-00000 16-10-328-019-0000 16-10-328-31-013-00000 16-10-331-013-00000 | 4145 W MONROE ST 4223 W JACKSON BIVD 4127 W ADAMS ST 2740 W LEXINGTON ST 4131 W JACKSON BIVD 3122 W HARRISON ST 4406 W WILCOX ST 4258 W CONGRESS PKWY 225 N LATROBE AVE 18 N LATROBE AVE 4742 W MADISON ST 3949 W ADAMS ST 4421 W WASHINGTON BIVD | Owned by City | RT-4 RT-4 RT-4 RT-4 RT-4 B3-3 RT-4 RT-4 RS-3 RS-3 B3-2 RM-5 RT-4 | 28 EAST GARFIELD PARK 28 WEST GARFIELD PARK 28 WEST GARFIELD PARK 28 WEST GARFIELD PARK 28 EAST GARFIELD PARK 28 EAST GARFIELD PARK 28 WEST GARFIELD PARK 28 WEST GARFIELD PARK 28 WEST GARFIELD PARK 28 WEST GARFIELD PARK 28 AUSTIN 28 AUSTIN 28 AUSTIN 28 WEST GARFIELD PARK | Partially Verified Partially Verified Partially Verified Partially Verified Partially Verified Unverified | 4/10/1975 - 1/9/1987 - 12/29/1975 - 1/20/1977 - 5/18/1972 - 6/30/1971 - |
| 16-15-217-014-0000 16-15-214-013-0000 16-13-404-026-0000 16-13-218-010-0000 16-13-129-037-0000 16-13-129-037-0000 16-15-225-025-0000 16-09-313-003-00000 16-10-328-019-0000 16-10-328-019-0000 16-10-3103-000000 16-10-3103-00000000000000000000000000000 | 4145 W MONROE ST 4223 W JACKSON BILVD 4127 W ADAMS ST 2740 W LEXINGTON ST 4131 W JACKSON BILVD 3122 W HARRISON ST 4406 W WILCOX ST 4258 W CONGRESS PKWY 225 N LATROBE AVE 18 N LATROBE AVE 18 N LATROBE AVE 4742 W MADISON ST 3949 W ADAMS ST 4421 W WASHINGTON BILVD 4543 W HARRISON ST | Owned by City | RT-4 RT-4 RT-4 RT-4 B3-3 RT-4 RT-4 RS-3 RS-3 B3-2 RM-5 RT-4 M1-2 | 28 EAST GARFIELD PARK 28 WEST GARFIELD PARK 28 WEST GARFIELD PARK 28 WEST GARFIELD PARK 28 EAST GARFIELD PARK 28 WEST GARFIELD PARK 28 AUSTIN 28 AUSTIN 28 AUSTIN 28 AUSTIN 28 WEST GARFIELD PARK | Partially Verified Partially Verified Partially Verified Partially Verified Partially Verified Unverified Partially Verified Partially Verified Partially Verified | 4/10/1975 - 1/9/1987 - 1/9/1987 - 1/2/9/1975 - 1/20/1977 - 5/18/1972 - 6/30/1971 |
| 16-15-217-014-0000 16-15-214-013-0000 16-15-218-010-0000 16-13-129-037-0000 16-13-129-037-0000 16-13-129-037-0000 16-09-313-003-0000 16-09-323-030-0000 16-10-328-019-0000 16-10-331-013-00000 16-10-331-013-00000 16-10-331-013-00000 16-10-104-032-00000 | 4145 W MONROE ST 4223 W JACKSON BLVD 4127 W ADAMS ST 2740 W LEXINGTON ST 4131 W JACKSON BLVD 3122 W HARRISON ST 4406 W WILCOX ST 4258 W CONGRESS PKWY 225 N LATROBE AVE 18 N LATROBE AVE 18 N LATROBE AVE 19 W MADISON ST 3949 W ADAMS ST 4421 W WASHINGTON BLVD 4543 W HARRISON ST 4720 W ERIE ST | Owned by City - | RT-4 RT-4 RT-4 RT-4 RT-4 B3-3 RT-4 RS-3 RS-3 B3-2 RM-5 RT-4 M1-2 RS-3 | 28 EAST GARFIELD PARK 28 WEST GARFIELD PARK 28 WEST GARFIELD PARK 28 WEST GARFIELD PARK 28 EAST GARFIELD PARK 28 EAST GARFIELD PARK 28 WEST GARFIELD PARK 28 WEST GARFIELD PARK 28 WEST GARFIELD PARK 28 WEST GARFIELD PARK 28 AUSTIN 28 AUSTIN 28 AUSTIN 28 WEST GARFIELD PARK | Partially Verified Partially Verified Partially Verified Partially Verified Partially Verified Unverified Unverified Unverified Unverified Unverified Unverified Unverified Partially Verified Unverified Partially Verified Unverified Partially Verified Unverified | 4/10/1975 - 1/9/1987 - 12/29/1975 - 1/20/1977 - 5/18/1972 - 6/30/1971 3/1/1978 - 2/3/1975 - |
| 16-15-217-014-0000 16-15-214-013-0000 16-13-404-026-0000 16-15-218-010-0000 16-13-129-037-0000 16-15-129-037-0000 16-15-225-025-0000 16-09-313-003-00000 16-10-328-019-0000 16-10-328-019-0000 16-11-313-013-00000 16-15-131-020-00000 16-10-04-032-00000 16-10-104-032-00000 16-13-311-025-00000 | 4145 W MONROE ST 4223 W JACKSON BIVD 4127 W ADAMS ST 2740 W LEXINGTON ST 4131 W JACKSON BIVD 3122 W HARRISON ST 4406 W WILCOX ST 4258 W CONGRESS PKWY 225 N LATROBE AVE 18 N LATROBE AVE 4742 W MADISON ST 3949 W ADAMS ST 4421 W WASHINGTON BIVD 4543 W HARRISON ST 4720 W ERIE ST 2840 W POLK ST | Owned by City | RT-4 RT-4 RT-4 RT-4 RT-4 B3-3 RT-4 RS-3 RS-3 B3-2 RM-5 RT-4 M1-2 RS-3 | 28 EAST GARFIELD PARK 28 WEST GARFIELD PARK 28 WEST GARFIELD PARK 28 WEST GARFIELD PARK 28 EAST GARFIELD PARK 28 EAST GARFIELD PARK 28 WEST GARFIELD PARK 28 WEST GARFIELD PARK 28 WEST GARFIELD PARK 28 WEST GARFIELD PARK 28 AUSTIN 28 AUSTIN 28 AUSTIN 28 WEST GARFIELD PARK 28 AUSTIN 28 AUSTIN 38 AUSTIN 48 A | Partially Verified Partially Verified Partially Verified Partially Verified Partially Verified Unverified Partially Verified Unverified Partially Verified | 4/10/1975 - 1/9/1987 - 1/9/1987 - 1/20/1975 - 1/20/1977 - 5/18/1972 - 6/30/1971 |
| 16-15-217-014-0000 16-15-214-013-0000 16-13-404-026-0000 16-13-218-010-0000 16-13-129-037-0000 16-13-129-037-0000 16-15-225-025-0000 16-09-313-003-00000 16-10-328-019-0000 16-10-328-019-0000 16-10-311-020-0000 16-10-311-020-0000 16-11-311-025-00000 16-13-311-025-00000 16-13-311-025-00000 16-13-311-025-00000 16-13-311-025-00000 | 4145 W MONROE ST 4223 W JACKSON BILVD 4127 W ADAMS ST 2740 W LEXINGTON ST 4131 W JACKSON BILVD 3122 W HARRISON ST 4406 W WILCOX ST 4258 W CONGRESS PKWY 225 N LATROBE AVE 18 N LATROBE AVE 18 N LATROBE AVE 4742 W MADISON ST 3949 W ADAMS ST 4421 W WASHINGTON BILVD 4543 W HARRISON ST 4720 W ERIE ST 2840 W POLK ST 3449 W MADISON ST | Owned by City - | RT-4 RT-4 RT-4 RT-4 RT-4 RT-4 RT-4 RS-3 RS-3 B3-2 RM-5 RT-4 M1-2 RS-3 RT-4 | 28 EAST GARFIELD PARK 28 WEST GARFIELD PARK 28 WEST GARFIELD PARK 28 WEST GARFIELD PARK 28 EAST GARFIELD PARK 28 WEST GARFIELD PARK 28 AUSTIN 28 AUSTIN 28 AUSTIN 28 WEST GARFIELD PARK 28 AUSTIN 28 EAST GARFIELD PARK 28 EAST GARFIELD PARK 28 EAST GARFIELD PARK | Partially Verified Partially Verified Partially Verified Partially Verified Partially Verified Unverified Unverified Unverified Unverified Unverified Unverified Unverified Partially Verified Unverified Unverified Partially Verified Unverified Partially Verified Partially Verified Partially Verified Partially Verified Partially Verified | 4/10/1975 - 1/9/1987 - 12/29/1975 - 1/20/1977 - 5/18/1972 - 6/30/1971 - 3/11/1978 - 2/3/1975 - 7/6/1979 - 3/24/1970 - |
| 16-15-217-014-0000 16-15-214-013-0000 16-15-214-013-0000 16-13-29-037-0000 16-13-129-037-0000 16-13-129-037-0000 16-13-129-037-0000 16-09-313-003-0000 16-09-323-030-0000 16-10-328-019-0000 16-10-331-013-0000 16-11-31-013-0000 16-13-31-10-00000 16-13-31-10-00000 16-11-31-10-10-00000 16-11-31-10-10-00000 16-11-219-010-00000 16-11-219-010-00000 | 4145 W MONROE ST 4223 W JACKSON BLVD 4127 W ADAMS ST 2740 W LEXINGTON ST 4131 W JACKSON BLVD 3122 W HARRISON ST 4406 W WILCOX ST 4258 W CONGRESS PKWY 225 N LATROBE AVE 18 N LATROBE AVE 18 N LATROBE AVE 4742 W MADISON ST 3949 W ADAMS ST 4421 W WASHINGTON BLVD 4543 W HARRISON ST 4720 W ERIE ST 2840 W POLK ST 3449 W MADISON ST 3421 S HOMAN AVE | Owned by City - | RT-4 RT-4 RT-4 RT-4 RT-4 B3-3 RT-4 RT-4 RS-3 B3-2 RM-5 RT-4 M1-2 RS-3 RT-4 C1-3 RM-5 | 28 EAST GARFIELD PARK 28 WEST GARFIELD PARK 28 WEST GARFIELD PARK 28 WEST GARFIELD PARK 28 EAST GARFIELD PARK 28 EAST GARFIELD PARK 28 WEST GARFIELD PARK 28 WEST GARFIELD PARK 28 WEST GARFIELD PARK 28 WEST GARFIELD PARK 28 AUSTIN 28 AUSTIN 28 WEST GARFIELD PARK 28 WEST GARFIELD PARK 28 WEST GARFIELD PARK 28 WEST GARFIELD PARK 28 AUSTIN 28 EAST GARFIELD PARK 28 AUSTIN 28 EAST GARFIELD PARK 28 AUSTIN 28 EAST GARFIELD PARK | Partially Verified Partially Verified Partially Verified Partially Verified Partially Verified Partially Verified Unverified Unverified Unverified Unverified Unverified Unverified Partially Verified Unverified Partially Verified Unverified Partially Verified Partially Verified Partially Verified Partially Verified Partially Verified | 4/10/1975 - 1/9/1987 - 12/29/1975 - 1/20/1977 - 5/18/1972 - 6/30/1971 3/1/1978 - 2/3/1975 - 7/6/1979 - 3/24/1970 - 9/27/1971 - |
| 16-15-217-014-0000 16-15-214-013-0000 16-13-2404-026-0000 16-13-218-010-0000 16-13-129-037-0000 16-13-129-037-0000 16-15-225-025-0000 16-09-313-003-00000 16-10-328-019-0000 16-10-328-019-0000 16-15-131-020-0000 16-15-131-020-0000 16-13-31-013-00000 16-13-31-013-00000 16-13-31-013-00000 16-13-31-013-00000 16-13-31-013-000000 16-13-31-013-000000000000000000000000000 | 4145 W MONROE ST 4223 W JACKSON BIVD 4127 W ADAMS ST 2740 W LEXINGTON ST 4131 W JACKSON BIVD 3122 W HARRISON ST 4406 W WILCOX ST 4258 W CONGRESS PKWY 225 N LATROBE AVE 18 N LATROBE AVE 4742 W MADISON ST 3949 W ADAMS ST 4421 W WASHINGTON BLVD 4543 W HARRISON ST 4720 W ERIE ST 2840 W POLK ST 3449 W MADISON ST 321 S HOMAN AVE 2728 W FLOURNOY ST | Owned by City | RT-4 RT-4 RT-4 RT-4 RT-4 RT-4 RT-4 RT-3 RS-3 RS-3 B3-2 RM-5 RT-4 M1-2 RS-3 RT-4 C1-3 RM-5 RT-4 C1-3 RM-5 | 28 EAST GARFIELD PARK 28 WEST GARFIELD PARK 28 WEST GARFIELD PARK 28 WEST GARFIELD PARK 28 EAST GARFIELD PARK 28 EAST GARFIELD PARK 28 WEST GARFIELD PARK 28 WEST GARFIELD PARK 28 WEST GARFIELD PARK 28 AUSTIN 28 AUSTIN 28 AUSTIN 28 WEST GARFIELD PARK 28 EAST GARFIELD PARK | Partially Verified Partially Verified Partially Verified Partially Verified Partially Verified Partially Verified Unverified Unverified Unverified Unverified Unverified Unverified Unverified Unverified Partially Verified | 4/10/1975 - 1/9/1987 - 12/29/1975 - 1/20/1977 - 5/18/1972 - 6/30/1971 - 3/1/1978 - 2/3/1975 - 7/6/1979 - 3/24/1970 - 9/27/1971 - 1/6/1983 - |
| 16-15-217-014-0000 16-15-214-013-0000 16-13-240-013-0000 16-13-218-010-0000 16-13-129-037-0000 16-13-129-037-0000 16-13-25-025-0000 16-09-313-003-0000 16-10-328-019-0000 16-10-328-019-0000 16-10-313-013-00000 16-10-313-013-00000 16-11-311-020-0000 16-11-311-020-0000 16-11-311-020-0000 16-11-31-01-01-01-01-01-01-01-01-01-01-01-01-01 | 4145 W MONROE ST 4223 W JACKSON BLVD 4127 W ADAMS ST 2740 W LEXINGTON ST 4131 W JACKSON BLVD 3122 W HARRISON ST 4406 W WILCOX ST 4258 W CONGRESS PKWY 225 N LATROBE AVE 18 N LATROBE AVE 1474 LATROBE AVE 4742 W MADISON ST 3949 W ADAMS ST 4421 W WASHINGTON BLVD 4543 W HARRISON ST 4720 W ERIE ST 2840 W POLK ST 3449 W MADISON ST 321 S HOMAN AVE 2728 W FLOURNOY ST 3848 W ADAMS ST | Owned by City - | RT-4 RT-4 RT-4 RT-4 RT-4 RT-4 RT-4 RT-4 | 28 EAST GARFIELD PARK 28 WEST GARFIELD PARK 28 WEST GARFIELD PARK 28 WEST GARFIELD PARK 28 EAST GARFIELD PARK 28 WEST GARFIELD PARK 28 AUSTIN 28 AUSTIN 28 AUSTIN 28 WEST GARFIELD PARK 28 EAST GARFIELD PARK | Partially Verified Partially Verified Partially Verified Partially Verified Partially Verified Partially Verified Unverified Unverified Unverified Unverified Unverified Unverified Unverified Partially Verified Unverified Partially Verified | 4/10/1975 - 1/9/1987 - 12/29/1975 - 1/20/1977 - 5/18/1972 - 6/30/1971 - 3/1/1978 - 2/3/1975 - 7/6/1979 - 3/24/1970 - 9/27/1971 - 1/6/1983 - 7/2/1970 - |
| 16-15-217-014-0000 16-15-214-013-0000 16-15-218-010-0000 16-15-218-010-0000 16-15-218-010-0000 16-15-218-010-0000 16-15-25-025-0000 16-15-25-025-0000 16-09-323-030-0000 16-10-328-019-0000 16-10-328-019-0000 16-11-311-020-0000 16-11-311-020-0000 16-13-311-020-0000 16-13-311-020-0000 16-13-311-020-0000 16-13-311-020-0000 16-13-311-020-0000 16-14-105-018-0000 16-14-105-018-00000 16-13-303-041-00000 16-13-303-041-00000 | 4145 W MONROE ST 4223 W JACKSON BLVD 4127 W ADAMS ST 2740 W LEXINGTON ST 4131 W JACKSON BLVD 3122 W HARRISON ST 4406 W WILCOX ST 4258 W CONGRESS PKWY 225 N LATROBE AVE 18 N LATROBE AVE 18 N LATROBE AVE 4742 W MADISON ST 3949 W ADAMS ST 4421 W WASHINGTON BLVD 4543 W HARRISON ST 4720 W ERIE ST 2840 W POLK ST 3449 W MADISON ST 321 S HOMAN AVE 2728 W FLOURNOY ST 3848 W ADAMS ST | Owned by City | RT-4 RT-4 RT-4 RT-4 RT-4 B3-3 RT-4 RT-4 RS-3 RS-3 RS-3 RS-3 RS-3 RT-4 M1-2 RS-3 RT-4 C1-3 RM-5 RT-4 RM-5 RT-4 RM-5 RT-4 | 28 EAST GARFIELD PARK 28 WEST GARFIELD PARK 28 WEST GARFIELD PARK 28 WEST GARFIELD PARK 28 EAST GARFIELD PARK 28 EAST GARFIELD PARK 28 EAST GARFIELD PARK 28 WEST GARFIELD PARK 28 WEST GARFIELD PARK 28 AUSTIN 28 AUSTIN 28 AUSTIN 28 WEST GARFIELD PARK 28 EAST GARFIELD PARK | Partially Verified Partially Verified Partially Verified Partially Verified Partially Verified Unverified Unverified Unverified Unverified Unverified Unverified Unverified Unverified Partially Verified Unverified Partially Verified | 4/10/1975 - 1/9/1987 - 12/29/1975 - 1/20/1977 - 5/18/1972 - 6/30/1971 - 3/1/1978 - 2/3/1975 - 7/6/1979 - 3/24/1970 - 9/27/1971 - 1/6/1983 - |
| 16-15-217-014-0000 16-15-214-013-0000 16-13-2404-026-0000 16-13-218-010-0000 16-13-129-037-0000 16-13-129-037-0000 16-15-225-025-0000 16-09-313-003-00000 16-10-328-019-0000 16-10-328-019-0000 16-11-106-003-00000 16-15-131-020-00000 16-11-132-000000 16-11-106-003-00000000000000000000000000 | 4145 W MONROE ST 4223 W JACKSON BIVD 4127 W ADAMS ST 2740 W LEXINGTON ST 4131 W JACKSON BIVD 3122 W HARRISON ST 4406 W WILCOX ST 4258 W CONGRESS PKWY 225 N LATROBE AVE 18 N LATROBE AVE 4742 W MADISON ST 3949 W ADAMS ST 4421 W WASHINGTON BLVD 4543 W HARRISON ST 4720 W ERIE ST 2840 W POLK ST 3449 W MADISON ST 3215 HOMMAN AVE 2728 W FLOURNOY ST 3848 W ADAMS ST 4808 W FLOURNOY ST 4930 W GLOUNNOY ST 4930 W GLOUNNOY ST 4930 W GLOUNNOY ST | Owned by City | RT-4 RT-4 RT-4 RT-4 RT-4 RT-4 RT-4 RT-4 | 28 EAST GARFIELD PARK 28 WEST GARFIELD PARK 28 WEST GARFIELD PARK 28 WEST GARFIELD PARK 28 EAST GARFIELD PARK 28 EAST GARFIELD PARK 28 EAST GARFIELD PARK 28 WEST GARFIELD PARK 28 WEST GARFIELD PARK 28 WEST GARFIELD PARK 28 AUSTIN 28 AUSTIN 28 AUSTIN 28 WEST GARFIELD PARK 28 WEST GARFIELD PARK 28 WEST GARFIELD PARK 28 WEST GARFIELD PARK 28 EAST GARFIELD PARK | Partially Verified Partially Verified Partially Verified Partially Verified Partially Verified Partially Verified Unverified Unverified Unverified Unverified Unverified Unverified Partially Verified Unverified Partially Verified | 4/10/1975 - 1/9/1987 - 12/29/1975 - 1/20/1977 - 5/18/1972 - 6/30/1971 - 3/1/1978 - 2/3/1975 - 7/6/1979 - 3/24/1970 - 9/27/1971 - 1/6/1983 - 7/2/1970 - |
| 16-15-217-014-0000 16-15-214-013-0000 16-13-244-026-0000 16-13-218-010-0000 16-13-129-037-0000 16-13-129-037-0000 16-15-225-025-0000 16-09-313-003-0000 16-10-328-019-0000 16-10-328-019-0000 16-10-328-019-0000 16-11-311-020-0000 16-11-311-020-0000 16-11-311-020-0000 16-11-311-020-0000 16-11-311-020-0000 16-13-310-30-0000 16-13-310-30-0000 16-13-303-00000 16-13-303-00000 16-13-303-00000 16-13-303-00000 16-13-303-00000 16-13-303-000000 16-13-303-000000000000000000000000000000 | 4145 W MONROE ST 4223 W JACKSON BLVD 4127 W ADAMS ST 2740 W LEXINGTON ST 4131 W JACKSON BLVD 3132 W HARRISON ST 4406 W WILCOX ST 4258 W CONGRESS PKWY 225 N LATROBE AVE 18 N LATROBE AVE 18 N LATROBE AVE 14742 W MADISON ST 3949 W ADAMS ST 4421 W WASHINGTON BLVD 4543 W HARRISON ST 4720 W ERIE ST 2840 W POLK ST 3449 W MADISON ST 321 S HOMAN AVE 2728 W FLOURNOY ST 3848 W ADAMS ST 2808 W FLOURNOY ST 3848 W ADAMS ST 2808 W FLOURNOY ST 4030 W GLADYS AVE 4011 W SUPERIOR ST | Owned by City - | RT-4 RT-4 RT-4 RT-4 RT-4 RT-4 RT-4 RT-4 | 28 EAST GARFIELD PARK 28 WEST GARFIELD PARK 28 WEST GARFIELD PARK 28 WEST GARFIELD PARK 28 EAST GARRIELD PARK 28 WEST GARFIELD PARK 28 AUSTIN 28 AUSTIN 28 AUSTIN 28 WEST GARFIELD PARK 28 WEST GARFIELD PARK 28 WEST GARFIELD PARK 28 WEST GARFIELD PARK 28 EAST GARFIE | Partially Verified Partially Verified Partially Verified Partially Verified Partially Verified Partially Verified Unverified Unverified Unverified Unverified Unverified Unverified Unverified Unverified Partially Verified Unverified Partially Verified | 4/10/1975 - 1/9/1987 - 12/29/1975 - 1/20/1977 - 5/18/1972 - 6/30/1971 - 3/1/1978 - 2/3/1975 - 7/6/1979 - 3/24/1970 - 9/27/1971 - 1/6/1983 - 7/2/1970 - |
| 16-15-217-014-0000 16-15-214-013-0000 16-15-214-013-0000 16-15-218-010-0000 16-15-218-010-0000 16-15-218-010-0000 16-15-25-025-0000 16-10-328-010-0000 16-10-328-019-0000 16-10-328-019-0000 16-10-331-013-0000 16-10-311-020-0000 16-13-311-025-0000 16-13-311-025-0000 16-13-311-025-0000 16-13-310-0000 16-13-30-010-0000 16-15-310-0000 16-15-310-0000 16-15-310-0000 16-10-010-010000 16-11-010-010000 16-11-010-010000 16-11-010-010000 16-11-010-0100000 16-11-010-0100000 16-11-010-010000000000 | 4145 W MONROE ST 4223 W JACKSON BLVD 4127 W ADAMS ST 2740 W LEXINGTON ST 4131 W JACKSON BLVD 3122 W HARRISON ST 4406 W WILCOX ST 4258 W CONGRESS PKWY 225 N LATROBE AVE 18 N LATROBE AVE 18 N LATROBE AVE 4742 W MADISON ST 3949 W ADAMS ST 4421 W WASHINGTON BLVD 4543 W HARRISON ST 4720 W ERIE ST 2840 W POLK ST 3449 W MADISON ST 321 S HOMAN AVE 2728 W FLOURNOY ST 3848 W ADAMS ST 2808 W FLOURNOY ST 4030 W GLADYS AVE 4611 W SUPERIOR ST 45506 W FULTON ST | Owned by City | RT-4 RT-4 RT-4 RT-4 RT-4 B3-3 RT-4 RT-4 RS-3 RS-3 RS-3 RS-3 RS-3 RT-4 M1-2 RS-3 RT-4 RM-5 RT-4 RM-5 RT-4 RM-5 RT-4 RM-5 RT-4 RM-5 RT-4 RM-1 RM-1 RM-1 RM-1 | 28 EAST GARFIELD PARK 28 WEST GARFIELD PARK 28 WEST GARFIELD PARK 28 WEST GARFIELD PARK 28 EAST GARFIELD PARK 28 EAST GARFIELD PARK 28 EAST GARFIELD PARK 28 WEST GARFIELD PARK 28 WEST GARFIELD PARK 28 WEST GARFIELD PARK 28 AUSTIN 28 AUSTIN 28 AUSTIN 28 WEST GARFIELD PARK 28 WEST GARFIELD PARK 28 WEST GARFIELD PARK 28 WEST GARFIELD PARK 28 EAST GARFIELD PARK 28 WEST GARFIELD PARK | Partially Verified Partially Verified Partially Verified Partially Verified Partially Verified Partially Verified Unverified Unverified Unverified Unverified Unverified Unverified Partially Verified Partially Verified Unverified Partially Verified Unverified Unverified Unverified Unverified Unverified Unverified Unverified Unverified | 4/10/1975 - 1/9/1987 - 12/29/1975 - 1/20/1977 - 5/18/1972 - 6/30/1971 3/1/1978 - 2/3/1975 - 7/6/1979 - 3/24/1970 - 9/27/1971 - 1/6/1983 - 7/2/1970 - 4/2/1970 - |
| 16-15-217-014-0000 16-15-214-013-0000 16-13-244-026-0000 16-13-218-010-0000 16-13-129-037-0000 16-13-129-037-0000 16-15-225-025-0000 16-09-313-003-0000 16-10-328-019-0000 16-10-328-019-0000 16-10-328-019-0000 16-11-311-020-0000 16-11-311-020-0000 16-11-311-020-0000 16-11-311-020-0000 16-11-311-020-0000 16-13-310-30-0000 16-13-310-30-0000 16-13-303-00000 16-13-303-00000 16-13-303-00000 16-13-303-00000 16-13-303-00000 16-13-303-000000 16-13-303-000000000000000000000000000000 | 4145 W MONROE ST 4223 W JACKSON BLVD 4127 W ADAMS ST 2740 W LEXINGTON ST 4131 W JACKSON BLVD 3132 W HARRISON ST 4406 W WILCOX ST 4258 W CONGRESS PKWY 225 N LATROBE AVE 18 N LATROBE AVE 18 N LATROBE AVE 14742 W MADISON ST 3949 W ADAMS ST 4421 W WASHINGTON BLVD 4543 W HARRISON ST 4720 W ERIE ST 2840 W POLK ST 3449 W MADISON ST 321 S HOMAN AVE 2728 W FLOURNOY ST 3848 W ADAMS ST 2808 W FLOURNOY ST 3848 W ADAMS ST 2808 W FLOURNOY ST 4030 W GLADYS AVE 4011 W SUPERIOR ST | Owned by City - | RT-4 RT-4 RT-4 RT-4 RT-4 RT-4 RT-4 RT-4 | 28 EAST GARFIELD PARK 28 WEST GARFIELD PARK 28 WEST GARFIELD PARK 28 WEST GARFIELD PARK 28 EAST GARRIELD PARK 28 WEST GARFIELD PARK 28 AUSTIN 28 AUSTIN 28 AUSTIN 28 WEST GARFIELD PARK 28 WEST GARFIELD PARK 28 WEST GARFIELD PARK 28 WEST GARFIELD PARK 28 EAST GARFIE | Partially Verified Partially Verified Partially Verified Partially Verified Partially Verified Partially Verified Unverified Unverified Unverified Unverified Unverified Unverified Unverified Unverified Partially Verified Unverified Partially Verified | 4/10/1975 - 1/9/1987 - 12/29/1975 - 1/20/1977 - 5/18/1972 - 6/30/1971 - 3/1/1978 - 2/3/1975 - 7/6/1979 - 3/24/1970 - 9/27/1971 - 1/6/1983 - 7/2/1970 - |
| 16-15-217-014-0000 16-15-214-013-0000 16-15-214-013-0000 16-15-218-010-0000 16-15-218-010-0000 16-15-218-010-0000 16-15-25-025-0000 16-10-328-010-0000 16-10-328-019-0000 16-10-328-019-0000 16-10-331-013-0000 16-10-311-020-0000 16-13-311-025-0000 16-13-311-025-0000 16-13-311-025-0000 16-13-310-0000 16-13-30-010-0000 16-15-310-0000 16-15-310-0000 16-15-310-0000 16-10-010-010000 16-11-010-010000 16-11-010-010000 16-11-010-010000 16-11-010-0100000 16-11-010-0100000 16-11-010-010000000000 | 4145 W MONROE ST 4223 W JACKSON BLVD 4127 W ADAMS ST 2740 W LEXINGTON ST 4131 W JACKSON BLVD 3122 W HARRISON ST 4406 W WILCOX ST 4258 W CONGRESS PKWY 225 N LATROBE AVE 18 N LATROBE AVE 18 N LATROBE AVE 4742 W MADISON ST 3949 W ADAMS ST 4421 W WASHINGTON BLVD 4543 W HARRISON ST 4720 W ERIE ST 2840 W POLK ST 3449 W MADISON ST 321 S HOMAN AVE 2728 W FLOURNOY ST 3848 W ADAMS ST 2808 W FLOURNOY ST 4030 W GLADYS AVE 4611 W SUPERIOR ST 45506 W FULTON ST | Owned by City | RT-4 RT-4 RT-4 RT-4 RT-4 B3-3 RT-4 RT-4 RS-3 RS-3 RS-3 RS-3 RS-3 RT-4 M1-2 RS-3 RT-4 RM-5 RT-4 RM-5 RT-4 RM-5 RT-4 RM-5 RT-4 RM-5 RT-4 RM-1 RM-1 RM-1 RM-1 | 28 EAST GARFIELD PARK 28 WEST GARFIELD PARK 28 WEST GARFIELD PARK 28 WEST GARFIELD PARK 28 EAST GARFIELD PARK 28 EAST GARFIELD PARK 28 EAST GARFIELD PARK 28 WEST GARFIELD PARK 28 WEST GARFIELD PARK 28 WEST GARFIELD PARK 28 AUSTIN 28 AUSTIN 28 AUSTIN 28 WEST GARFIELD PARK 28 WEST GARFIELD PARK 28 WEST GARFIELD PARK 28 WEST GARFIELD PARK 28 EAST GARFIELD PARK 28 WEST GARFIELD PARK | Partially Verified Partially Verified Partially Verified Partially Verified Partially Verified Partially Verified Unverified Unverified Unverified Unverified Unverified Unverified Partially Verified Partially Verified Unverified Partially Verified Unverified Unverified Unverified Unverified Unverified Unverified Unverified Unverified | 4/10/1975 - 1/9/1987 - 12/29/1975 - 1/20/1977 - 5/18/1972 - 6/30/1971 3/1/1978 - 2/3/1975 - 7/6/1979 - 3/24/1970 - 9/27/1971 - 1/6/1983 - 7/2/1970 - 4/2/1970 - |
| 16-15-217-014-0000 16-15-214-013-0000 16-13-2404-026-0000 16-13-218-010-0000 16-13-129-037-0000 16-13-129-037-0000 16-15-225-025-0000 16-09-313-003-0000 16-10-328-019-0000 16-10-328-019-0000 16-11-106-003-0000 16-15-131-020-0000 16-11-104-032-0000 16-11-104-032-0000 16-11-219-010-0000 16-13-310-010-0000 16-13-310-010-0000 16-13-310-010-0000 16-13-303-041-0000 16-13-303-041-0000 16-13-303-041-0000 16-15-131-0310-01000 16-15-131-0310-01000 16-10-103-0118-0000 16-10-103-0118-00000 16-10-103-0118-00000 16-10-103-0118-00000 16-10-310-0118-00000 16-10-310-0118-00000 16-10-310-0118-00000 16-10-310-0118-00000 | 4145 W MONROE ST 4223 W JACKSON BIVD 4127 W ADAMS ST 2740 W LEXINGTON ST 4131 W JACKSON BIVD 3122 W HARRISON ST 4406 W WILCOX ST 4258 W CONGRESS PKWY 225 N LATROBE AVE 18 N LATROBE AVE 4742 W MADISON ST 3499 W ADAMS ST 4421 W WASHINGTON BIVD 4543 W HARRISON ST 4720 W ERIE ST 2840 W POLK ST 3449 W MADISON ST 3215 HOMMAN AVE 2728 W FLOURNOY ST 3848 W ADAMS ST 4030 W GLADYS AVE 4611 W SUPERIOR ST 4030 W GLADYS AVE 4611 W SUPERIOR ST 4506 W FLUTON ST 3108 W HARRISON ST | Owned by City | RT-4 RT-4 RT-4 RT-4 RT-4 RT-4 RT-4 RT-3 RS-3 RS-3 RS-3 RS-3 RS-3 RT-4 M1-2 RS-3 RT-4 RM-5 RT-4 RT-4 RT-4 RT-4 RT-4 RT-4 RT-4 RT-4 | 28 EAST GARFIELD PARK 28 WEST GARFIELD PARK 28 WEST GARFIELD PARK 28 WEST GARFIELD PARK 28 EAST GARFIELD PARK 28 EAST GARFIELD PARK 28 EAST GARFIELD PARK 28 WEST GARFIELD PARK 28 WEST GARFIELD PARK 28 AUSTIN 28 AUSTIN 28 AUSTIN 28 AUSTIN 28 WEST GARFIELD PARK 28 WEST GARFIELD PARK 28 WEST GARFIELD PARK 28 EAST GARFIELD PARK 28 WEST GARFIELD PARK 28 AUSTIN 38 WEST GARFIELD PARK 38 PARFIELD PARK 38 PARFI | Partially Verified Partially Verified Partially Verified Partially Verified Partially Verified Partially Verified Unverified Unverified Unverified Unverified Unverified Unverified Unverified Partially Verified Unverified Partially Verified Unverified Unverified Unverified Partially Verified Partially Verified | 4/10/1975 - 1/9/1987 - 12/29/1975 - 1/20/1977 - 5/18/1972 - 6/30/1971 - 3/1/1978 - 2/3/1975 - 7/6/1979 - 3/24/1970 - 9/27/1971 - 1/6/1983 - 7/2/1970 - 4/2/1970 - 6/30/1971 - |
| 16-15-217-014-0000 16-15-214-013-0000 16-13-244-026-0000 16-13-2404-026-0000 16-13-218-010-0000 16-13-129-037-0000 16-13-129-037-0000 16-15-225-025-0000 16-09-313-003-00000 16-10-328-019-0000 16-10-328-019-0000 16-10-328-019-0000 16-11-104-003-00000 16-11-104-003-00000 16-11-104-003-00000 16-13-310-104-000000 16-13-310-104-0000000000000000000000000000 | 4145 W MONROE ST 4223 W JACKSON BLVD 4127 W ADAMS ST 2740 W LEXINGTON ST 4131 W JACKSON BLVD 3122 W HARRISON ST 4406 W WILCOX ST 4258 W CONGRESS PKWY 225 N LATROBE AVE 18 N LATROBE AVE 1742 W MADISON ST 3949 W ADAMS ST 4421 W WASHINGTON BLVD 4543 W HARRISON ST 4720 W ERIE ST 2840 W POLK ST 3449 W MADISON ST 321 S HOMAN AVE 2728 W FLOURNOY ST 3848 W ADAMS ST 2808 W FLOURNOY ST 4930 W GLADYS AVE 4611 W SUPERIOR ST 4500 W FULTON ST 4500 W FULTON ST 3108 W HARRISON ST 3108 W HARRISON ST 3108 W HARRISON ST | Owned by City - | RT-4 RT-4 RT-4 RT-4 RT-4 RT-4 RT-4 RT-4 | 28 EAST GARFIELD PARK 28 WEST GARFIELD PARK 28 WEST GARFIELD PARK 28 WEST GARFIELD PARK 28 EAST GARRIELD PARK 28 WEST GARFIELD PARK 28 AUSTIN 28 AUSTIN 28 AUSTIN 28 WEST GARFIELD PARK 28 WEST GARFIELD PARK 28 WEST GARFIELD PARK 28 WEST GARFIELD PARK 28 EAST GARFIELD PARK 28 WEST GARFIELD PARK 28 WEST GARFIELD PARK 28 WEST GARFIELD PARK 28 EAST GARFIELD PARK | Partially Verified Partially Verified Partially Verified Partially Verified Partially Verified Unverified Unverified Unverified Unverified Unverified Unverified Unverified Unverified Partially Verified Unverified Partially Verified Unverified Partially Verified Unverified Partially Verified Unverified Unverified Unverified Unverified Unverified Unverified Unverified Unverified Unverified Partially Verified Partially Verified Partially Verified Partially Verified Partially Verified | 4/10/1975 - 1/9/1987 - 12/29/1975 - 1/20/1977 - 5/18/1972 - 6/30/1971 - 3/1/1978 - 2/3/1975 - 7/6/1979 - 3/24/1970 - 9/27/1971 - 1/6/1983 - 7/2/1970 - 4/2/1970 - 6/30/1971 - |
| 16-15-217-014-0000 16-15-214-013-0000 16-15-214-013-0000 16-13-404-026-0000 16-15-218-010-0000 16-13-129-037-0000 16-13-129-037-0000 16-15-225-025-0000 16-09-313-003-0000 16-10-328-019-0000 16-10-328-019-0000 16-10-331-013-0000 16-113-11-020-0000 16-13-311-025-0000 16-13-311-025-0000 16-13-311-025-0000 16-13-310-018-0000 16-13-13-400-013-0000 16-13-13-400-013-0000 16-13-13-10-018-0000 16-13-13-10-018-0000 16-13-13-19-018-0000 16-13-13-19-018-0000 16-13-13-19-018-0000 16-13-13-19-018-0000 16-13-13-19-018-0000 16-13-113-117-00000 16-13-117-050-00000 16-13-117-050-00000 16-13-117-050-00000 16-13-117-050-00000 | 4145 W MONROE ST 4223 W JACKSON BLVD 4127 W ADAMS ST 2740 W LEXINGTON ST 4131 W JACKSON BLVD 3122 W HARRISON ST 4406 W WILCOX ST 4258 W CONGRESS PKWY 225 N LATROBE AVE 18 N LATROBE AVE 18 N LATROBE AVE 18 N LATROBE AVE 18 W MADAMS ST 4421 W WASHINGTON BLVD 4543 W HARRISON ST 3429 W WADAMS ST 3449 W WADAMS ST 4210 W WASHINGTON BLVD 4543 W HARRISON ST 4720 W ERIE ST 2840 W POLK ST 3449 W MADISON ST 321 S HOMAN AVE 2728 W FLOURNOY ST 3848 W ADAMS ST 4030 W GLADYS AVE 4611 W SUPERIOR ST 4556 W FLOURNOY ST 3108 W HARRISON ST 3104 W FIFTH AVE 211 STROY ST | Owned by City | RT-4 RT-4 RT-4 RT-4 RT-4 RT-4 RT-4 RT-3 RT-3 RT-3 RT-3 RT-3 RT-4 RT-5 RT-4 RT-5 RT-4 RT-5 RT-4 RT-5 RT-4 RT-6 RT-1 RT-1 RT-1 RT-1 RT-1 RT-1 RT-1 RT-1 | 28 EAST GARFIELD PARK 28 WEST GARFIELD PARK 28 WEST GARFIELD PARK 28 WEST GARFIELD PARK 28 EAST GARFIELD PARK 28 EAST GARFIELD PARK 28 EAST GARFIELD PARK 28 WEST GARFIELD PARK 28 WEST GARFIELD PARK 28 WEST GARFIELD PARK 28 AUSTIN 28 AUSTIN 28 AUSTIN 28 WEST GARFIELD PARK 28 WEST GARFIELD PARK 28 WEST GARFIELD PARK 28 WEST GARFIELD PARK 28 EAST GARFIELD PARK 28 EAST GARFIELD PARK 28 EAST GARFIELD PARK 28 EAST GARFIELD PARK 28 WEST GARFIELD PARK 28 EAST GARFIELD PARK 28 WEST GARFIELD PARK 28 WEST GARFIELD PARK 28 WEST GARFIELD PARK 28 WEST GARFIELD PARK 28 EAST GARFIELD PARK | Partially Verified Partially Verified Partially Verified Partially Verified Partially Verified Partially Verified Unverified Unverified Unverified Unverified Unverified Unverified Unverified Unverified Partially Verified Unverified Unverified Unverified Unverified Partially Verified | 4/10/1975 - 1/9/1987 - 1/9/1987 - 1/20/1975 - 1/20/1977 - 5/18/1972 - 6/30/1971 - 3/11/1978 - 2/3/1975 - 7/6/1979 - 3/24/1970 - 9/27/1971 - 1/6/1983 - 7/2/1970 - 4/2/1970 - 6/30/1971 - 8/26/1983 - |
| 16-15-217-014-0000 16-15-214-013-0000 16-13-244-013-0000 16-13-2404-026-0000 16-13-218-010-0000 16-15-218-010-0000 16-15-218-010-0000 16-15-225-025-0000 16-09-313-003-00000 16-10-328-019-0000 16-10-328-019-0000 16-10-328-019-0000 16-11-104-003-00000 16-11-104-003-00000 16-11-104-003-00000 16-13-311-020-00000 16-13-311-020-00000 16-13-303-000000 16-13-303-000000000000000000000000000000 | 4145 W MONROE ST 4223 W JACKSON BLVD 4127 W ADAMS ST 2740 W LEXINGTON ST 4131 W JACKSON BLVD 3122 W HARRISON ST 4406 W WILCOX ST 4258 W CONGRESS PKWY 225 N LATROBE AVE 18 N MADISON ST 3949 W ADAMS ST 4722 W WABHINGTON BLVD 4543 W HARRISON ST 4720 W ERIE ST 2840 W POLK ST 3449 W MADISON ST 321 S HOMAN AVE 2728 W FLOURNOY ST 3848 W ADAMS ST 2808 W FLOURNOY ST 4030 W GLADYS AVE 4611 W SUPERIOR ST 4506 W FULTON ST 3108 W HARRISON ST 3104 W HIETH AVE 211 S TROY ST 725 N CICERO AVE 4404 W WILCOX ST | Owned by City | RT-4 RT-4 RT-4 RT-4 RT-4 RT-4 RT-4 RT-3 RT-3 RT-3 RT-3 RT-3 RT-5 RT-4 M1-2 RT-5 RT-4 RT-5 RT-4 RT-5 RT-4 RT-1 RT-1 RT-1 RT-1 RT-1 RT-1 RT-1 RT-1 | 28 EAST GARFIELD PARK 28 WEST GARFIELD PARK 28 WEST GARFIELD PARK 28 WEST GARFIELD PARK 28 EAST GARRIELD PARK 28 EAST GARRIELD PARK 28 WEST GARFIELD PARK 28 WEST GARFIELD PARK 28 WEST GARFIELD PARK 28 WEST GARFIELD PARK 28 AUSTIN 28 AUSTIN 28 AUSTIN 28 WEST GARFIELD PARK 28 WEST GARFIELD PARK 28 WEST GARFIELD PARK 28 WEST GARFIELD PARK 28 EAST GARFIELD PARK 28 WEST GARFIELD PARK 28 WEST GARFIELD PARK 28 WEST GARFIELD PARK 28 EAST GARFIELD PARK 38 EAST GARFIE | Partially Verified Partially Verified Partially Verified Partially Verified Partially Verified Partially Verified Unverified Unverified Unverified Unverified Unverified Unverified Unverified Unverified Partially Verified Unverified Partially Verified Unverified Partially Verified Unverified Unverified Unverified Unverified Unverified Unverified Unverified Unverified Partially Verified Unverified Unverified Unverified Unverified Unverified Partially Verified | 4/10/1975 - 1/9/1987 - 12/29/1975 - 1/20/1977 - 5/18/1972 - 6/30/1971 - 3/1/1978 - 2/3/1975 - 7/6/1979 - 3/24/1970 - 9/27/1971 - 1/6/1983 - 7/2/1970 - 4/2/1970 - 6/30/1971 - |
| 16-15-217-014-0000 16-15-214-013-0000 16-13-2404-026-0000 16-13-218-010-0000 16-13-129-037-0000 16-13-129-037-0000 16-15-225-025-0000 16-09-313-003-0000 16-10-328-019-0000 16-10-328-019-0000 16-11-328-019-0000 16-11-311-020-0000 16-11-311-020-0000 16-11-311-025-0000 16-11-311-025-0000 16-11-311-025-0000 16-11-311-025-0000 16-11-310-010000 16-11-310-010000 16-11-310-010000 16-11-310-010000 16-11-310-010000 16-11-310-010000 16-11-310-010000 16-11-310-010000 16-11-310-010000 16-11-310-0100000 16-11-310-0100000 16-11-310-0100000 16-11-310-0100000 16-11-310-01000000 16-11-310-010000000000000000000000000000 | 4145 W MONROE ST 4223 W JACKSON BIVD 4127 W ADAMS ST 2740 W LEXINGTON ST 4131 W JACKSON BIVD 3122 W HARRISON ST 4406 W WILCOX ST 4258 W CONGRESS PKWY 225 N LATROBE AVE 18 N LATROBE AVE 4742 W MADISON ST 3499 W ADAMS ST 4421 W WASHINGTON BLVD 4543 W HARRISON ST 4720 W ERE ST 2840 W POLK ST 3449 W MADISON ST 3215 HOMAN AVE 2728 W FLOURNOY ST 3848 W ADAMS ST 4030 W GLADYS AVE 4611 W SUPERIOR ST 4506 W PULTON ST 3108 W HARRISON ST 3108 W HARRISON ST 3108 W HARRISON ST 3108 W HARRISON ST | Owned by City | RT-4 RT-4 RT-4 RT-4 RT-4 RT-4 RT-4 RT-3 RS-3 RS-3 RS-3 RS-3 RS-3 RT-4 M1-2 RT-4 RM-5 RT-4 RM-5 RT-4 RM-5 RT-4 RM-5 RT-4 RM-5 RT-4 RM-5 RT-4 RT-4 RT-4 RT-4 RT-4 RT-4 RT-4 RT-5 RT-4 RT-4 RT-5 RT-6 RT-7 RT-7 RT-7 RT-7 RT-7 RT-7 RT-7 RT-7 | 28 EAST GARFIELD PARK 28 WEST GARFIELD PARK 28 WEST GARFIELD PARK 28 WEST GARFIELD PARK 28 EAST GARFIELD PARK 28 EAST GARFIELD PARK 28 EAST GARFIELD PARK 28 WEST GARFIELD PARK 28 WEST GARFIELD PARK 28 AUSTIN 28 AUSTIN 28 AUSTIN 28 AUSTIN 28 AUSTIN 28 WEST GARFIELD PARK 28 WEST GARFIELD PARK 28 EAST GARFIELD PARK 28 WEST GARFIELD PARK 28 EAST GARFIELD PARK | Partially Verified Partially Verified Partially Verified Partially Verified Partially Verified Partially Verified Unverified Unverified Unverified Unverified Unverified Unverified Unverified Unverified Partially Verified Unverified Unverified Unverified Unverified Partially Verified | 4/10/1975 - 1/9/1987 - 1/9/1987 - 1/20/1975 - 1/20/1977 - 5/18/1972 - 6/30/1971 - 3/11/1978 - 2/3/1975 - 7/6/1979 - 3/24/1970 - 9/27/1971 - 1/6/1983 - 7/2/1970 - 4/2/1970 - 6/30/1971 - 8/26/1983 - |

| 16-13-101-002-0000 | 3037 W MADISON ST | Owned by City | - | B3-3 | 28 EAST GARFIELD PARK | Unverified | - |
|------------------------------------------|-------------------------------------------|--------------------------------|---|--------------|------------------------|--------------------------|--------------|
| 16-13-326-032-0000 | 1138 S WHIPPLE ST | Owned by City | - | RT-4 | 28 NORTH LAWNDALE | Partially Verified | 8/23/1977 - |
| 16-15-114-027-0000 | 4516 W JACKSON BLVD | Owned by City | - | RT-4 | 28 WEST GARFIELD PARK | Unverified | - |
| 16-13-404-007-0000 | 2741 W FLOURNOY ST | Owned by City | - | RT-4 | 28 EAST GARFIELD PARK | Partially Verified | 12/28/1979 - |
| 16-13-404-029-0000 | 2734 W LEXINGTON ST | Owned by City | - | RT-4 | 28 EAST GARFIELD PARK | Partially Verified | 5/9/1978 - |
| 16-13-318-016-0000 | 2921 W ARTHINGTON ST | Owned by City | - | RT-4 | 28 EAST GARFIELD PARK | Partially Verified | 5/2/1978 - |
| 16-09-215-003-0000 | 610 N CICERO AVE | Owned by City | - | B3-1 | 28 AUSTIN | Unverified | = = |
| 16-13-309-048-0000 | 3020 W POLK ST | Owned by City | - | RT-4 | 28 EAST GARFIELD PARK | Partially Verified | 7/27/1973 - |
| 16-14-101-026-0000 | 24 S HAMLIN BLVD | Owned by City | - | RM-5 | 28 WEST GARFIELD PARK | Partially Verified | 11/9/1989 - |
| 16-15-131-017-0000 | 508 S KILBOURN AVE | Owned by City | _ | RT-4 | 28 WEST GARFIELD PARK | Partially Verified | 3/19/1987 - |
| 16-09-413-020-0000 | 174 N LEAMINGTON AVE | Owned by City | _ | RS-3 | 28 AUSTIN | Partially Verified | 3,13,130, |
| 16-15-205-017-0000 | 4209 W MONROE ST | Owned by City | | RT-4 | 28 WEST GARFIELD PARK | Partially Verified | 9/16/1987 - |
| 16-15-110-003-0000 | 4506 W ADAMS ST | Owned by City | _ | RT-4 | 28 WEST GARFIELD PARK | Partially Verified | 10/9/2003 - |
| | | | - | B3-3 | | | |
| 16-13-129-035-0000 | 3128 W HARRISON ST | Owned by City | - | | 28 EAST GARFIELD PARK | Partially Verified | 6/30/1971 - |
| 16-13-326-009-0000 | 1123 S ALBANY AVE | Owned by City | - | RT-4 | 28 NORTH LAWNDALE | Unverified | - |
| 16-15-223-004-0000 | 4049 W GLADYS AVE | Owned by City | - | RT-4 | 28 WEST GARFIELD PARK | Partially Verified | 10/3/1973 - |
| 16-13-112-017-0000 | 202 S TROY ST | Owned by City | - | RM-5 | 28 EAST GARFIELD PARK | Partially Verified | 1/24/1969 - |
| 16-14-111-002-0000 | 3853 W GLADYS AVE | Owned by City | - | RM-5 | 28 WEST GARFIELD PARK | Unverified | - |
| 16-15-227-002-0000 | 4057 W VAN BUREN ST | Owned by City | - | RT-4 | 28 WEST GARFIELD PARK | Partially Verified | 2/22/1977 - |
| 16-09-223-041-0000 | 514 N CICERO AVE | Owned by City | - | C2-1 | 28 AUSTIN | Unverified | - |
| 16-10-102-037-0000 | 4700 W HURON ST | Owned by City | - | RS-3 | 28 AUSTIN | Unverified | - |
| 16-15-223-017-0000 | 4015 W GLADYS AVE | Owned by City | - | RT-4 | 28 WEST GARFIELD PARK | Unverified | = = |
| 16-14-219-012-0000 | 318 S CHRISTIANA AVE | Owned by City | - | C2-3 | 28 EAST GARFIELD PARK | Partially Verified | 7/6/1976 - |
| 16-09-412-012-0000 | 215 N LA CROSSE AVE | Owned by City | - | RT-4 | 28 AUSTIN | Unverified | = = |
| 16-09-421-016-0000 | 128 N LECLAIRE AVE | Owned by City | - | RT-4 | 28 AUSTIN | Partially Verified | - |
| 16-13-323-013-0000 | 2828 W FILLMORE ST | Owned by City | - | RT-4 | 28 NORTH LAWNDALE | Partially Verified | 12/29/1975 - |
| 16-09-316-039-0000 | 5414 W WASHINGTON BLVD | Owned by City | - | RS-3 | 28 AUSTIN | Partially Verified | - |
| 16-10-310-017-0000 | 4508 W FULTON ST | Owned by City | _ | M1-2 | 28 WEST GARFIELD PARK | Unverified | _ |
| 16-09-229-037-0000 | 442 N CICERO AVE | Owned by City | | C1-1 | 28 AUSTIN | Unverified | |
| 16-15-113-020-0000 | 4630 W GLADYS AVE | Owned by City | _ | POS-2 | 28 AUSTIN | Partially Verified | |
| | | | - | RT-4 | | | 11/14/1006 |
| 16-15-203-017-0000 | 4056 W MONROE ST | Owned by City | - | | 28 WEST GARFIELD PARK | Partially Verified | 11/14/1986 - |
| 16-15-206-022-0000 | 4103 W MONROE ST | Owned by City | - | RT-4 | 28 WEST GARFIELD PARK | Unverified | |
| 16-15-220-038-0000 | 4316 W VAN BUREN ST | Owned by City | - | RT-4 | 28 WEST GARFIELD PARK | Partially Verified | 6/16/1986 - |
| 16-15-213-025-0000 | 4222 W JACKSON BLVD | Owned by City | - | RT-4 | 28 WEST GARFIELD PARK | Partially Verified | 3/1/1973 - |
| 16-15-227-007-0000 | 4045 W VAN BUREN ST | Owned by City | - | RT-4 | 28 WEST GARFIELD PARK | Partially Verified | 4/21/1982 - |
| 16-13-101-015-0000 | 29 S ALBANY AVE | Owned by City | - | RT-4 | 28 EAST GARFIELD PARK | Partially Verified | 1/27/1976 - |
| 16-13-100-039-0000 | 3124 W MONROE ST | Owned by City | - | RM-5 | 28 EAST GARFIELD PARK | Partially Verified | 5/5/1983 - |
| 16-15-221-041-0000 | 4200 W VAN BUREN ST | Owned by City | - | RT-4 | 28 WEST GARFIELD PARK | Unverified | - |
| 16-13-102-038-0000 | 3041 W FIFTH AVE | Owned by City | _ | C1-2 | 28 EAST GARFIELD PARK | Partially Verified | 3/1/1973 - |
| 16-13-404-001-0000 | 701 S CALIFORNIA AVE | Owned by City | | B3-2 | 28 EAST GARFIELD PARK | Partially Verified | 9/28/1977 - |
| 16-10-103-019-0000 | 4609 W SUPERIOR ST | Owned by City | _ | M1-1 | 28 AUSTIN | Unverified | -,, |
| 16-15-113-011-0000 | 4627 W JACKSON BLVD | Owned by City | | RS-3 | 28 AUSTIN | Partially Verified | |
| | 3122 W FIFTH AVE | | - | C1-3 | | | 8/23/1977 - |
| 16-13-107-042-0000 | | Owned by City | - | | 28 EAST GARFIELD PARK | Partially Verified | |
| 16-13-129-033-0000 | 3132 W HARRISON ST | Owned by City | - | B3-3 | 28 EAST GARFIELD PARK | Partially Verified | 6/30/1971 - |
| 16-15-219-009-0000 | 4033 W JACKSON BLVD | Owned by City | - | RT-4 | 28 WEST GARFIELD PARK | Unverified | - |
| 16-15-203-018-0000 | 4054 W MONROE ST | Owned by City | - | RT-4 | 28 WEST GARFIELD PARK | Partially Verified | - |
| 16-13-326-040-0000 | 3044 W ROOSEVELT RD | Owned by City | - | C1-3 | 28 NORTH LAWNDALE | Partially Verified | 10/10/1974 - |
| 16-14-103-017-0000 | 3854 W WILCOX ST | Owned by City | - | RM-5 | 28 WEST GARFIELD PARK | Partially Verified | 7/6/1976 - |
| 16-13-129-043-0000 | 3104 W HARRISON ST | Owned by City | - | B3-3 | 28 EAST GARFIELD PARK | Partially Verified | 6/30/1971 - |
| 16-15-223-008-0000 | 4039 W GLADYS AVE | Owned by City | - | RT-4 | 28 WEST GARFIELD PARK | Unverified | - |
| 16-13-412-027-0000 | 2701 W POLK ST | Owned by City | - | M1-2 | 28 EAST GARFIELD PARK | Partially Verified | 2/28/1978 - |
| 16-15-210-005-0000 | 4145 W WILCOX ST | Owned by City | - | RT-4 | 28 WEST GARFIELD PARK | Unverified | - |
| 16-09-229-035-0000 | 446 N CICERO AVE | Owned by City | _ | C2-1 | 28 AUSTIN | Unverified | - |
| 16-13-327-016-0000 | 1141 S WHIPPLE ST | Owned by City | _ | RT-4 | 28 NORTH LAWNDALE | Partially Verified | 11/21/1985 - |
| 16-13-101-001-0000 | 3039 W MADISON ST | Owned by City | | B3-3 | 28 EAST GARFIELD PARK | Unverified | 11/21/1303 |
| | | | _ | PD 30 | 28 NEAR WEST SIDE | | |
| 17-19-213-017-0000 | 1815 W HASTINGS ST | Owned by City | - | | | Partially Verified | 4/22/4000 |
| 16-15-211-013-0000 | 4029 W WILCOX ST | Owned by City | - | RT-4 | 28 WEST GARFIELD PARK | Partially Verified | 1/22/1980 - |
| 16-14-222-002-0000 | 3321 W GLADYS AVE | Owned by City | - | RM-5 | 28 EAST GARFIELD PARK | Unverified | |
| 16-14-112-001-0000 | 3953 W VAN BUREN ST | Owned by City | - | RM-5 | 28 WEST GARFIELD PARK | Partially Verified | 3/26/1974 - |
| 16-13-129-029-0000 | 3142 W HARRISON ST | Owned by City | - | B3-3 | 28 EAST GARFIELD PARK | Partially Verified | 6/30/1971 - |
| 16-16-208-020-0000 | 5821 W ADAMS BLVD | Owned by City | - | POS-1 | 29 AUSTIN | Unverified | - |
| 16-16-221-073-0000 | 508 S CICERO AVE | Owned by City | - | B3-2 | 29 AUSTIN | Verified | 11/14/2001 - |
| 16-05-427-014-0000 | 5846 W CHICAGO AVE | Owned by City | - | B3-2 | 29 AUSTIN | Verified | 1/27/1999 - |
| 16-08-401-021-0000 | 316 N MAYFIELD AVE | Owned by City | - | RS-3 | 29 AUSTIN | Partially Verified | - |
| 16-16-220-002-0000 | 4945 W VAN BUREN ST | Owned by City | - | RS-3 | 29 AUSTIN | Unverified | = = |
| 16-05-228-015-0000 | 5746 W DIVISION ST | Owned by City | - | C1-1 | 29 AUSTIN | Unverified | |
| 16-08-420-024-0000 | 5822 W MADISON ST | Owned by City | _ | PD 828 | 29 AUSTIN | Unverified | _ |
| 16-16-215-079-1003 | 4923 W JACKSON BLVD | Owned by City | _ | RT-4 | 29 AUSTIN | Verified | 3/14/2013 - |
| 16-16-107-031-0000 | 5309 W ADAMS ST | Owned by City | | RS-3 | 29 AUSTIN | Unverified | |
| 16-16-108-010-0000 | 5235 W ADAMS ST | Owned by City | _ | RS-3 | 29 AUSTIN | Unverified | |
| 16-08-405-001-0000 | 5637 W LAKE ST | Owned by City | | B3-2 | 29 AUSTIN | Unverified | |
| 16-08-405-001-0000 | 116 N WALLER AVE | Owned by City | - | RT-4 | 29 AUSTIN 29 AUSTIN | Unverified | _ |
| | | | - | | | | - |
| 16-16-220-011-0000 16-16-221-010-0000 | 4923 W VAN BUREN ST 5070 W HARRISON ST | Owned by City Owned by City | | RS-3 M1-2 | 29 AUSTIN 29 AUSTIN | Unverified Unverified | - |
| | | | - | | | | - |
| 16-16-215-057-0000 | 4852 W GLADYS AVE | Owned by City | - | RS-3 | 29 AUSTIN | Unverified | 0.000.000 |
| 16-05-405-015-0000 | 1107 N MASSASOIT AVE | Owned by City | - | RS-3 | 29 AUSTIN | Verified | 9/25/1996 - |
| 16-05-426-032-0000 | 5930 W CHICAGO AVE | Owned by City | - | C2-2 | 29 AUSTIN | Unverified | - |
| 16-08-405-002-0000 | 5631 W LAKE ST | Owned by City | - | B3-2 | 29 AUSTIN | Unverified | - |
| 16-05-406-015-0000 | 1127 N WALLER AVE | Owned by City | - | RS-3 | 29 AUSTIN | Verified | 6/14/1984 - |
| 16-08-409-008-0000 | 219 N MENARD AVE | Owned by City | - | RS-3 | 29 AUSTIN | Verified | 2/28/1978 - |
| 16-08-410-022-0000 | 212 N PARKSIDE AVE | Owned by City | - | RS-3 | 29 AUSTIN | Verified | 9/26/1973 - |
| 16-16-215-068-0000 | 4824 W GLADYS AVE | Owned by City | - | RS-3 | 29 AUSTIN | Unverified | |
| 16-16-219-034-0000 | 4821 W GLADYS AVE | Owned by City | - | RS-3 | 29 AUSTIN | Unverified | - |
| 16-09-314-019-0000 | 150 N PINE AVE | Owned by City | - | RS-3 | 29 AUSTIN | Unverified | _ |
| 16-08-225-019-0000 | 5800 W LAKE ST | Owned by City | _ | B3-3 | 29 AUSTIN | Unverified | _ |
| 16-05-426-033-0000 | 5928 W CHICAGO AVE | Owned by City | _ | C2-2 | 29 AUSTIN | Verified | 12/17/1981 - |
| 16-16-220-024-0000 | 4825 W VAN BUREN ST | Owned by City | _ | RS-3 | 29 AUSTIN | Verified | 12/20/2017 - |
| 16-16-215-079-1002 | 4923 W JACKSON BLVD | Owned by City | _ | RT-4 | 29 AUSTIN 29 AUSTIN | Verified | 11/15/2011 - |
| | | | - | | | | 11/15/2011 - |
| 16-08-201-005-0000 | 5835 W CHICAGO AVE | Owned by City | | B3-2 | 29 AUSTIN | Unverified | - |
| 16-08-405-003-0000 | 339 N PARKSIDE AVE | Owned by City | - | B3-2 | 29 AUSTIN | Unverified | - |
| 16-16-308-052-0000 | 756 S LARAMIE AVE | Owned by City | - | RS-3 | 29 AUSTIN | Unverified | - |
| 16-16-104-036-0000 | 5301 W MONROE ST | Owned by City | - | RS-3 | 29 AUSTIN | Unverified | - |
| 16-16-106-042-0000 | 5514 W QUINCY ST | Owned by City | - | RS-3 | 29 AUSTIN | Unverified | - |
| 16-05-429-033-0000 | 5704 W CHICAGO AVE | Owned by City | - | B3-2 | 29 AUSTIN | Unverified | - |
| 16-08-201-006-0000 | 5831 W CHICAGO AVE | Owned by City | - | B3-2 | 29 AUSTIN | Unverified | - |
| 16-08-215-009-0000 | 629 N PARKSIDE AVE | Owned by City | - | RT-4 | 29 AUSTIN | Unverified | - |
| 16-17-413-013-0000 | 5736 W ROOSEVELT RD | Owned by City | - | M2-2 | 29 AUSTIN | Verified | 12/14/1998 - |
| 16-16-221-078-0000 | 520 S CICERO AVE | Owned by City | - | B3-2 | 29 AUSTIN | Unverified | |
| 16-16-221-074-0000 | 510 S CICERO AVE | Owned by City | - | B3-2 | 29 AUSTIN | Verified | 10/12/1982 - |
| 16-08-206-016-0000 | 734 N PARKSIDE AVE | Owned by City | - | RT-4 | 29 AUSTIN | Unverified | - |
| 16-08-215-013-0000 | 613 N PARKSIDE AVE | Owned by City | - | RT-4 | 29 AUSTIN | Unverified | |
| | | | | | | | |

| 16-09-318-010-0000 | | | | | | |
|--------------------------------------------------------------------------------------------------------------------------------------------------------------------------------------------------------------------------------------------------------------------------------------------------------------------------------------------------------------------------------------------------------------------------------------------------------------------------------------------------------------------------------------------------------------------------------------------------------------------------------------------------------------------------------------------------------------------------------------------------------------------------------------------------------------------------------------------------------------------------------------------------------------------------------------------------------------------------------------------------------------------------------------------------------------------------------------------------------------------------------------------------------------------------------------------------------------------------------------------------------------------------------------------------------------------------------------------------------------------------------------------------------------------------------------------------------------------------------------------------------------------------------------------------------------------------------------------------------------------------------------------------------------------------------------------------------------------------------------------------------------------------------------------------------------------------------------------------------------------------------------------------|--------------------------------------------------------------------------------------------------------------------------------------------------------------------------------------------------------------------------------------------------------------------------------------------------------------------------------------------------------------------------------------------------------------------------------------------------------------------------------------------------------------------------------------------------------------------------------------------------------------------------------------------------------------------------------------------------------------------------------------------------------------------------------------------------------------------------------------------------------------------------------------------------------------------------------------------------------------------------------------------------------------------------------------------------------------------------------------------------------------------------------------------------------------------------------------------------------------------------------------------------------------------------------------------------------------------------------------------------------------------------------------------------------------------------------------------------------------------------------------------------------------------------------------------------------------------------------------------------------------------------------------------------------------------------------------------------------------------------------------------------------------------------------------------------------------------------------------------------------------------------------------------------------------------------------------------------------------------------------------------------------------------------------------------------------------------------------------------------------------------------------|-----------------------------------------------------------------------------------------------------------------------------------------------------------------------------------------------------------------------------------------------------------------------------------------------------------------------------------------------------------------------------------------------------------------------------------------------------------------------------------------------------------------------------------------------------------------------------------------------------------------------------------------------------------------------------------------------------------------------------------------------------------------------------------------------------------------------------------------------------------------------------------------------------------------------------------------------------------------------------------------------------------------------------------------------------------------------------------------------------------------------------------------------------------------------------------------------------------------------------------------------------------------------------------------------------------------------------------------------------------------------------------------------------------------------------------------------------------------|---------------------------------------------------------------------------------------------------------------------------------------------------------------------------------------------------------------------------------------------------------------------------------------------------------|--------------------------------------------------------------------------------------------------------------------------------------------------------------------------------------------------------------------------------------------------------------------------------------------------------------------------------------------------------------------------------------------------------------------------------------------------------------------------------------------------------------------------------------------------------------------------------------------------------------------------------------------------------------------------------------------------------------------------------------------------------------------------------------------------------------------------------------------------------------------------------------------------------------------------------------------------------------------------------------------------------------------------------------------------------------------------------------------------------------------------------------------------------------------------------------------------------------------------------------------------------------------------------------------------------------------------------------------------------------------------------------------------------------------------------------------------------------------------------------------------------------------------------------------------------------------------------------------------------------------------------------------------------------------------------------------------------------------------------------------------------------------------------------------------------------------------------------------------------------------------------------------------------------------------------------------------------------------------------------------------------------------------------------------------------------------------------------------------------------------------------|--------------------------------------------------------------------------------------------------------------------------------------------------------------------------------------------------------------------------------------------------------------------------------------------------------------------------------------------------------------------------------------------------------------------------------------------------------------------------------------------------------------------------------------------------------------------------------------------------------------------------------------------------------------------------------------------------------------------------------------------------------------------------------------------------------------------------------------------------------------------------------------------------------------------------------------------------------------------------------------------------------------------------------------------------------------------------------------------------------------------------------------------------------------------------------------------------------------------------------------------------------------------------------------------------------------------------------------------------------------------------------------------------------------------------------------------------------------------------------------------------------------------------------------------------------------------------------------------------------------------------------------------------------------------------------------------------------------------------------------------------------------------------------------------------------------------------------------------------------------------------------------------------------------------------------------------------------------------------------------------------------------------------------------------------------------------------------------------------------------------------------|----------------------------------------------------------|
| | 48 N PINE AVE | Owned by City - | RT-4 | 29 AUSTIN | Unverified - | - |
| 16-05-426-034-0000 | 5926 W CHICAGO AVE | Owned by City - | C2-2 | 29 AUSTIN | Verified | 12/17/1981 - |
| 16-08-421-022-0000 | 5728 W MADISON ST | Owned by City - | PD 828 | 29 AUSTIN | Unverified - | - |
| 16-08-405-030-0000 | 327 N PARKSIDE AVE | Owned by City - | RS-3 | 29 AUSTIN | Unverified - | - |
| 16-16-114-028-0000 | 5524 W VAN BUREN ST | Owned by City - | RT-4 | 29 AUSTIN | Unverified - | = |
| 16-08-422-026-0000 | 5666 W MADISON ST | Owned by City - | PD 828 | 29 AUSTIN | Unverified - | - |
| 16-08-422-036-0000 | 5678 W MADISON ST | Owned by City - | PD 828 | 29 AUSTIN | Unverified - | = |
| 16-09-314-016-0000 | 158 N PINE AVE | Owned by City - | RT-4 | 29 AUSTIN | Unverified - | - |
| 16-09-314-012-0000 | 5517 W WEST END AVE | Owned by City - | RT-4 | 29 AUSTIN | Unverified - | - |
| 16-05-401-021-0000 | 1150 N MAYFIELD AVE | Owned by City - | RS-3 | 29 AUSTIN | Unverified - | _ |
| 13-32-309-022-0000 | 1738 N MERRIMAC AVE | Owned by City - | RS-3 | 29 AUSTIN | Unverified - | _ |
| 16-16-221-079-0000 | 522 S CICERO AVE | Owned by City - | B3-2 | 29 AUSTIN | Partially Verified - | _ |
| 16-08-415-048-1001 | 132 N WALLER AVE | Owned by City - | RT-4 | 29 AUSTIN | Unverified - | _ |
| 16-16-108-034-0000 | 204 S LARAMIE AVE | Owned by City - | B3-2 | 29 AUSTIN | Partially Verified | 3/12/1982 - |
| 16-16-220-077-0000 | 422 S CICERO AVE | Owned by City - | B3-2 | 29 AUSTIN | Unverified - | -,, |
| 16-08-421-021-0000 | 5730 W MADISON ST | Owned by City - | PD 828 | 29 AUSTIN | Unverified - | _ |
| 16-17-409-018-0000 | 1114 S MASON AVE | Owned by City - | RS-3 | 29 AUSTIN | Unverified - | _ |
| 16-08-421-023-0000 | 5722 W MADISON ST | Owned by City - | PD 828 | 29 AUSTIN | Unverified - | _ |
| 16-09-319-013-0000 | 27 N PINE AVE | Owned by City - | RS-3 | 29 AUSTIN | Unverified - | _ |
| 16-08-422-023-0000 | 5672 W MADISON ST | Owned by City - | PD 828 | 29 AUSTIN | Unverified - | _ |
| 16-16-120-002-0000 | 515 S CENTRAL AVE | Owned by City - | RT-4 | 29 AUSTIN | Partially Verified | 1/14/1986 - |
| 16-16-221-076-0000 | 512 S CICERO AVE | Owned by City - | B3-2 | 29 AUSTIN | Partially Verified | 3/18/1981 - |
| 16-16-303-042-0000 | 5555 W LEXINGTON ST | Owned by City - | M1-2 | 29 AUSTIN | Unverified - | 3/10/1301 |
| 16-08-422-025-0000 | 5668 W MADISON ST | Owned by City - | PD 828 | 29 AUSTIN | Unverified - | |
| 16-08-214-015-0000 | 627 N WALLER AVE | Owned by City - | RS-3 | 29 AUSTIN | Unverified - | _ |
| 16-16-100-030-0000 | 5534 W MONROE ST | Owned by City - | RS-3 | 29 AUSTIN | Unverified - | _ |
| 16-16-122-026-0000 | 5210 W HARRISON ST | | RS-3 | 29 AUSTIN | Partially Verified | 4/15/1915 - |
| 16-08-420-046-0000 | 5810 W MADISON ST | Owned by City - Owned by City - | PD 828 | 29 AUSTIN | Unverified - | 4/13/1913 - |
| | 5423 W HARRISON ST | | | | | 4/12/1976 - |
| 16-16-301-008-0000 | | Owned by city | C1-2 | 29 AUSTIN | Partially Verified | |
| 16-08-420-047-0000 | 5800 W MADISON ST | Owned by City - | PD 828 | 29 AUSTIN | Partially Verified Partially Verified - | 12/21/2006 - |
| 16-08-416-034-0000 16-08-420-025-0000 | 5677 W WEST END AVE 5812 W MADISON ST | Owned by City - Owned by City - | RT-4 PD 828 | 29 AUSTIN 29 AUSTIN | Partially Verified - Unverified - | - |
| | | | | | | - |
| 16-08-422-024-0000 | 5670 W MADISON ST | Owned by City - | PD 828 | 29 AUSTIN | Unverified - | = |
| 16-05-401-020-0000 | 1152 N MAYFIELD AVE | Owned by City - | RS-3 | 29 AUSTIN | Unverified - | - |
| 16-02-315-030-0000 | 5942 W CORTLAND ST | Owned by City - | RS-3 | 29 AUSTIN | Unverified - | - |
| 13-21-215-040-0000 | 3804 N CICERO AVE | Owned by City - | B3-1 | 30 PORTAGE PARK | Unverified - | - |
| 13-21-231-027-0000 | 3624 N CICERO AVE | Owned by City - | B3-1 | 30 PORTAGE PARK | Unverified - | - |
| 13-26-123-012-0000 | 2829 N PULASKI RD | Owned by City - | M1-1 | 30 AVONDALE | Unverified - | - |
| 13-21-215-041-0000 | 3800 N CICERO AVE | Owned by City - | B3-1 | 30 PORTAGE PARK | Unverified - | - |
| 13-22-320-047-0000 | 3200 N KILPATRICK AVE | Owned by City - | M1-1 | 30 PORTAGE PARK | Unverified - | - |
| 13-23-303-011-0000 | 3540 N AVONDALE AVE | Owned by City - | RS-3 | 30 AVONDALE | Unverified - | - |
| 13-23-303-010-0000 | 3546 N AVONDALE AVE | Owned by City - | RS-3 | 30 AVONDALE | Unverified - | - |
| 13-22-422-014-0000 | 3345 N KEDVALE AVE | Owned by City - | RS-3 | 30 IRVING PARK | Verified | 4/22/2014 - |
| 13-22-114-009-0000 | 3705 N CICERO AVE | Owned by City - | B3-1 | 30 PORTAGE PARK | Unverified - | = |
| 13-22-114-011-0000 | 4750 W WAVELAND AVE | Owned by City - | B3-1 | 30 PORTAGE PARK | Unverified - | - |
| 13-29-207-045-0000 | 3145 N PARKSIDE AVE | Owned by City - | B1-1 | 31 BELMONT CRAGIN | Unverified - | - |
| 14-30-302-008-0000 | 2762 N CLYBOURN AVE | Owned by City - | PD 728 | 32 LINCOLN PARK | Unverified - | - |
| 17-20-302-005-0000 | 1719 N ASHLAND AVE | Owned by City Y | M1-2 | 32 WEST TOWN | Partially Verified - | - |
| 17-20-302-001-0000 | 1715 N ASHLAND AVE | Owned by City Y | M1-2 | 32 WEST TOWN | Partially Verified - | - |
| 13-26-408-031-0000 | 2603 N MILWAUKEE AVE | Owned by City - | B3-3 | 32 LOGAN SQUARE | Unverified - | - |
| 14-29-311-001-0000 | 2533 N ASHLAND AVE | Owned by City - | B3-2 | 32 LINCOLN PARK | Unverified - | - |
| 17-20-302-043-0000 | 1717 N ASHLAND AVE | Owned by City Y | M1-2 | 32 WEST TOWN | Partially Verified - | - |
| 13-25-314-057-0000 | 3131 W LOGAN BLVD | Owned by City - | B3-3 | 32 LOGAN SQUARE | Verified | 6/18/2008 - |
| 13-25-314-058-0000 | 2550 N MILWAUKEE AVE | Owned by City - | B3-3 | 32 LOGAN SQUARE | Partially Verified - | - |
| | | | | | | |
| 14-31-112-001-0000 | 2346 W PALMER ST | Owned by City - | RT-4 | 32 LOGAN SQUARE | Partially Verified - | - |
| 14-31-112-001-0000 | 2346 W PALMER ST | | | | | - |
| 14-31-112-001-0000 13-24-402-002-0000 | | Owned by City - | RT-4 POS-1 RS-3 | 32 LOGAN SQUARE 33 AVONDALE 33 AVONDALE | Unverified - | - - - |
| 14-31-112-001-0000 13-24-402-002-0000 16-12-111-008-0000 | 2346 W PALMER ST 2554 W BELMONT AVE 3012 N ALBANY AVE | Owned by City - Owned by City - | POS-1 RS-3 | 33 AVONDALE 33 AVONDALE | Unverified - Unverified - | - - - |
| 14-31-112-001-0000 13-24-402-002-0000 | 2346 W PALMER ST 2554 W BELMONT AVE | Owned by City - Owned by City - Owned by City - | POS-1 RS-3 RM-5 | 33 AVONDALE 33 AVONDALE 33 ALBANY PARK | Unverified - | - - - |
| 14-31-112-001-0000 13-24-402-002-0000 16-12-111-008-0000 13-12-316-033-0000 | 2346 W PALMER ST 2554 W BELMONT AVE 3012 N ALBANY AVE 4815 N SACRAMENTO AVE 915 W 120TH ST | Owned by City - Owned by City - Owned by City - Owned by City - | POS-1 RS-3 RM-5 PMD 10 | 33 AVONDALE 33 AVONDALE 33 ALBANY PARK 34 WEST PULLMAN | Unverified - Unverified - Unverified - Unverified - | - - - - |
| 14-31-112-001-0000 13-24-402-002-0000 16-12-111-008-0000 13-12-316-033-0000 25-29-203-002-0000 | 2346 W PALMER ST 2554 W BELMONT AVE 3012 N ALBANY AVE 4815 N SACRAMENTO AVE | Owned by City - | POS-1 RS-3 RM-5 | 33 AVONDALE 33 AVONDALE 33 ALBANY PARK | Unverified - Unverified - Unverified - | - - - - 5/7/1984 - |
| 14-31-112-001-0000 13-24-402-002-0000 16-12-111-008-0000 13-12-316-033-0000 25-29-203-002-0000 25-29-209-047-0000 | 2346 W PALMER ST 2554 W BELMONT AVE 3012 N ALBANY AVE 4815 N SACRAMENTO AVE 915 W 120TH ST 12130 5 GREEN ST 11934 S UNION AVE | Owned by City - | POS-1 RS-3 RM-5 PMD 10 PMD 10 | 33 AVONDALE 33 AVONDALE 33 ALBANY PARK 34 WEST PULLMAN 34 WEST PULLMAN | Unverified - Unverified - Unverified - Unverified - Unverified - Verified | 5/7/1984 - |
| 14-31-112-001-0000 13-24-402-002-0000 16-12-111-008-0000 13-12-316-033-0000 25-29-203-002-0000 25-29-209-047-0000 25-28-101-033-0000 | 2346 W PALMER ST 2554 W BELMONT AVE 3012 N ALBANY AVE 4815 N SACRAMENTO AVE 915 W 120TH ST 12130 S GREEN ST | Owned by City - | POS-1 RS-3 RM-5 PMD 10 PMD 10 RS-3 | 33 AVONDALE 33 AVONDALE 33 ALBANY PARK 34 WEST PULLMAN 34 WEST PULLMAN 34 WEST PULLMAN | Unverified - Unverified - Unverified - Unverified - Unverified - | 5/7/1984 - - 11/30/1982 - |
| 14-31-112-001-0000 13-24-402-002-0000 16-12-111-008-0000 13-12-316-033-0000 25-29-203-002-0000 25-29-209-047-0000 25-28-101-033-0000 25-16-206-036-0000 | 2346 W PALMER ST 2554 W BELMONT AVE 3012 N ALBANY AVE 4815 N SACRAMENTO AVE 915 W 120TH ST 12130 S GREEN ST 11934 S UNION AVE 334 W 104TH PL | Owned by City | POS-1 RS-3 RM-5 PMD 10 PMD 10 RS-3 RS-2 | 33 AVONDALE 33 AVONDALE 33 ALBANY PARK 34 WEST PULLMAN 34 WEST PULLMAN 34 WEST PULLMAN 34 WEST PULLMAN | Unverified - Unverified - Unverified - Unverified - Unverified - Verified Partially Verified - | - |
| 1431-112-001-0000 13-24-402-002-0000 16-12-111-008-0000 13-12-316-033-0000 25-29-209-047-0000 25-28-101-033-0000 25-16-206-036-0000 25-21-426-001-0000 | 2346 W PALMER ST 2554 W BELMONT AVE 3012 N ALBANY AVE 4815 N SACRAMENTO AVE 915 W 120TH ST 12130 5 GREEN ST 11934 S UNION AVE 334 W 104TH PL 147 W 118TH ST 12137 5 HALSTED ST | Owned by City - Owned by City Y Owned by City Y | POS-1 RS-3 RM-5 PMD 10 PMD 10 RS-3 RS-2 RS-3 | 33 AVONDALE 33 AVONDALE 33 ALBANY PARK 34 WEST PULLMAN | Unverified - Unverified - Unverified - Unverified - Unverified - Verified - Verified - Verified - Verified - Verified - Verified - | - 11/30/1982 - 7/10/2002 - |
| 14-31-112-001-0000 13-24-402-002-0000 16-12-111-108-0000 13-12-316-033-0000 25-29-203-002-0000 25-29-203-002-0000 25-28-101-033-0000 25-16-206-036-0000 25-21-16-015-0000 25-21-16-015-0000 | 2346 W PALMER ST 2554 W BELMONT AVE 3012 N ALBANY AVE 4815 N SACRAMENTO AVE 915 W 120TH ST 12130 S GREEN ST 11934 S UNION AVE 334 W 104TH PL 147 W 118TH ST 12137 S HALSTED ST 11119 S ASHLAND AVE | Owned by City | POS-1 RS-3 RM-5 PMD 10 PMD 10 RS-3 RS-2 RS-3 C1-1 RT-4 | 33 AVONDALE 33 AVONDALE 33 ALBANY PARK 34 WEST PULLMAN 34 WEST PULLMAN 34 WEST PULLMAN 34 ROSELAND 34 WEST PULLMAN 34 WORGAN PARK | Unverified - Unverified - Unverified - Unverified - Unverified - Verified Partially Verified Verified Verified Verified Verified | 11/30/1982 - 7/10/2002 - 6/2/2010 - |
| 1431-112-001-0000 13-24-402-002-0000 16-12-111-008-0000 13-12-316-033-0000 25-29-209-047-0000 25-28-101-033-0000 25-16-206-036-0000 25-28-116-015-0000 25-28-116-015-0000 25-21-204-007-0000 25-21-204-007-0000 | 2346 W PALMER ST 2554 W BELMONT AVE 3012 N ALBANY AVE 4815 N SACRAMENTO AVE 915 W 120TH ST 12130 S GREEN ST 11934 S UNION AVE 334 W 104TH PL 147 W 118TH ST 12137 S HALSTED ST 11119 S ASHLAND AVE 321 W 111TH PL | Owned by City | POS-1 RS-3 RM-5 PMD 10 PMD 10 RS-3 RS-2 RS-3 C1-1 RT-4 | 33 AVONDALE 33 AVONDALE 33 ALBANY PARK 34 WEST PULLMAN 34 WEST PULLMAN 34 WEST PULLMAN 34 ROSELAND 34 WEST PULLMAN 34 WEST PULLMAN 34 WEST PULLMAN 34 WEST PULLMAN 34 MOSEAN PARK 34 ROSELAND | Unverified - Unverified - Unverified - Unverified - Unverified - Verified - Verified - Verified Verified Verified Verified Verified Verified | - 11/30/1982 - 7/10/2002 - |
| 14-31-112-001-0000 13-24-402-002-0000 13-12-402-002-0000 13-12-316-033-0000 25-29-203-002-0000 25-29-203-047-0000 25-28-101-033-0000 25-16-206-036-0000 25-28-116-015-0000 25-28-116-015-0000 25-28-116-015-0000 25-29-204-007-0000 25-29-204-007-0000 25-29-204-007-0000 | 2346 W PALMER ST 2554 W BELMONT AVE 3012 N A LBANY AVE 4815 N SACRAMENTO AVE 915 W 120TH ST 12130 5 GREEN ST 11934 S UNION AVE 334 W 104TH PL 147 W 118TH ST 12137 5 HALSTED ST 11119 5 ASHLAND AVE 321 W 111TH PL 850 W 122ND ST | Owned by City | POS-1 RS-3 RM-5 PMD 10 PMD 10 RS-3 RS-2 RS-3 C1-1 RT-4 RS-3 PMD 10 | 33 AVONDALE 33 AVONDALE 33 ALBANY PARK 34 WEST PULLMAN | Unverified - Unverified - Unverified - Unverified - Unverified - Verified Partially Verified Verified Verified Verified Verified | 11/30/1982 - 7/10/2002 - 6/2/2010 - |
| 14-31-112-001-0000 13-24-402-002-0000 13-12-402-002-0000 13-12-316-033-0000 25-29-203-002-0000 25-29-209-047-0000 25-18-101-033-0000 25-14-26-001-0000 25-21-16-015-0000 25-19-204-007-0000 25-21-204-007-0000 25-29-209-036-0000 25-16-423-021-0000 | 2346 W PALMER ST 2554 W BELMONT AVE 3012 N ALBANY AVE 4815 N SACRAMENTO AVE 915 W 120TH ST 12130 S GREEN ST 11934 S UNION AVE 334 W 104TH PL 147 W 118TH ST 12137 5 HALSTED ST 11119 S ASHLAND AVE 321 W 111TH PL 850 W 122ND ST 342 W 110TH PL | Owned by City | POS-1 RS-3 RM-5 PMD 10 PMD 10 RS-3 RS-2 RS-3 C1-1 RT-4 RS-3 PMD 10 RS-3 | 33 AVONDALE 33 AVONDALE 33 ALBANY PARK 34 WEST PULLMAN 34 WEST PULLMAN 34 ROSELAND 34 WEST PULLMAN 34 ROSELAND 34 WEST PULLMAN 34 WEST PULLMAN 34 WEST PULLMAN 34 WEST PULLMAN 34 MORGAN PARK 34 ROSELAND 34 WEST PULLMAN 34 ROSELAND | Unverified - Unverified - Unverified - Unverified - Unverified - Verified - Verified - Verified - Verified - Verified - Verified - Unverified - Unverified - Unverified - Unverified - | - 11/30/1982 - 7/10/2002 - 6/2/2010 - |
| 14-31-112-001-0000 13-24-402-002-0000 13-12-402-002-0000 13-12-316-033-0000 25-29-203-002-0000 25-29-203-047-0000 25-28-101-033-0000 25-16-206-036-0000 25-28-116-015-0000 25-28-116-015-0000 25-28-116-015-0000 25-29-204-007-0000 25-29-204-007-0000 25-29-204-007-0000 | 2346 W PALMER ST 2554 W BELMONT AVE 3012 N A LBANY AVE 4815 N SACRAMENTO AVE 915 W 120TH ST 12130 5 GREEN ST 11934 S UNION AVE 334 W 104TH PL 147 W 118TH ST 12137 5 HALSTED ST 11119 5 ASHLAND AVE 321 W 111TH PL 850 W 122ND ST | Owned by City | POS-1 RS-3 RM-5 PMD 10 PMD 10 RS-3 RS-2 RS-3 C1-1 RT-4 RS-3 PMD 10 | 33 AVONDALE 33 AVONDALE 33 ALBANY PARK 34 WEST PULLMAN | Unverified - Unverified - Unverified - Unverified - Unverified - Verified - | - 11/30/1982 - 7/10/2002 - 6/2/2010 - |
| 14-31-112-001-0000 13-24-402-002-0000 16-12-111-008-0000 13-12-316-033-0000 25-29-209-047-0000 25-28-101-033-0000 25-16-206-036-0000 25-28-116-015-0000 25-28-116-015-0000 25-29-209-036-0000 25-21-204-007-0000 25-21-204-007-0000 25-21-204-007-0000 25-21-204-007-0000 25-21-204-007-0000 | 2346 W PALMER ST 2554 W BELMONT AVE 3012 N ALBANY AVE 4815 N SACRAMENTO AVE 915 W 120TH ST 12130 S GREEN ST 11934 S UNION AVE 334 W 104TH PL 147 W 118TH ST 12137 S HALSTED ST 11119 S ASHLAND AVE 321 W 111TH PL 850 W 122ND ST 342 W 110TH PL | Owned by City | POS-1 RS-3 RM-5 PMD 10 PMD 10 RS-3 RS-2 RS-3 C1-1 RT-4 RS-3 PMD 10 | 33 AVONDALE 33 AVONDALE 33 ALBANY PARK 34 WEST PULLMAN 34 WEST PULLMAN 34 WEST PULLMAN 34 ROSELAND 34 WEST PULLMAN 34 WEST PULLMAN 34 WEST PULLMAN 34 MORGAN PARK 34 ROSELAND 34 WEST PULLMAN 34 ROSELAND 34 WEST PULLMAN 34 ROSELAND 34 WEST PULLMAN | Unverified - Unverified - Unverified - Unverified - Unverified - Verified - Verified - Verified - Verified - Verified - Verified - Unverified - Unverified - Unverified - Unverified - Unverified - Unverified - | - 11/30/1982 - 7/10/2002 - 6/2/2010 - |
| 14-31-112-001-0000 13-24-402-002-0000 13-12-402-002-0000 13-12-316-033-0000 25-29-203-002-0000 25-28-101-033-0000 25-12-206-0000 25-28-116-015-0000 25-28-116-015-0000 25-28-116-015-0000 25-28-116-015-0000 25-29-209-036-0000 25-16-423-021-0000 25-29-209-036-0000 25-16-423-021-0000 25-29-210-004-00000 25-28-1102-038-0000 | 2346 W PALMER ST 2554 W BELMONT AVE 3012 N A LBANY AVE 4815 N SACRAMENTO AVE 915 W 120TH ST 12130 5 GREEN ST 11934 S UNION AVE 334 W 104TH PL 147 W 118TH ST 12137 S HALSTED ST 11119 S ASHLAND AVE 321 W 111TH PL 850 W 122ND ST 342 W 110TH PL 12111 S GREEN ST 640 W 120TH ST | Owned by City | POS-1 RS-3 RM-5 PMD 10 PMD 10 RS-3 RS-2 RS-3 C1-1 RT-4 RS-3 PMD 10 RS-3 PMD 10 RT-4 | 33 AVONDALE 33 AVONDALE 33 ALBANY PARK 34 WEST PULLMAN 34 WEST PULLMAN 34 ROSELAND 34 WEST PULLMAN 34 ROSELAND 34 WEST PULLMAN | Unverified - Unverified - Unverified - Unverified - Unverified - Verified - Unverified - | - 11/30/1982 - 7/10/2002 - 6/2/2010 - |
| 14-31-112-001-0000 13-24-402-002-0000 13-12-402-002-0000 13-12-316-033-0000 25-29-203-002-0000 25-29-209-047-0000 25-28-101-033-0000 25-14-26-001-0000 25-21-16-015-0000 25-19-204-007-0000 25-21-204-007-0000 25-22-210-000 | 2346 W PALMER ST 2554 W BELMONT AVE 3012 N ALBANY AVE 4815 N SACRAMENTO AVE 915 W 120TH ST 12130 S GREEN ST 11934 S UNION AVE 334 W 104TH PL 147 W 118TH ST 12137 S HALSTED ST 11119 S ASHLAND AVE 321 W 111TH PL 850 W 122ND ST 342 W 110TH PL 12111 S GREEN ST 640 W 120TH ST | Owned by City | POS-1 RS-3 RM-5 PMD 10 PMD 10 RS-3 RS-2 RS-3 C1-1 RT-4 RS-3 PMD 10 RS-3 PMD 10 RS-3 | 33 AVONDALE 33 AVONDALE 33 ALBANY PARK 34 WEST PULLMAN 34 WEST PULLMAN 34 ROSELAND 34 WEST PULLMAN 34 ROSELAND 34 WEST PULLMAN 34 MORGAN PARK 34 ROSELAND 34 WEST PULLMAN 34 WEST PULLMAN 34 WEST PULLMAN 34 ROSELAND 34 WEST PULLMAN | Unverified - Unverified - Unverified - Unverified - Unverified - Verified - Partially Verified - Verified - Verified - Verified - Unverified - | - 11/30/1982 - 7/10/2002 - 6/2/2010 - |
| 14-31-112-001-0000 13-24-402-002-0000 16-12-111-008-0000 13-12-316-033-0000 25-29-209-047-0000 25-28-101-033-0000 25-16-206-036-0000 25-28-116-015-0000 25-28-116-015-0000 25-29-209-036-0000 25-29-209-036-0000 25-28-102-038-0000 25-28-102-038-0000 25-28-107-030-0000 25-28-107-030-0000 | 2346 W PALMER ST 2554 W BELMONT AVE 3012 N ALBANY AVE 4815 N SACRAMENTO AVE 915 W 120TH ST 12130 5 GREEN ST 11934 S UNION AVE 334 W 104TH PL 147 W 118TH ST 12137 S HALSTEO ST 11119 S ASHLAND AVE 321 W 111TH PL 850 W 122ND ST 342 W 110TH PL 12111 5 GREEN ST 640 W 120TH ST 11198 S STEWART AVE 12020 S LOWE AVE | Owned by City | POS-1 RS-3 RM-5 PMD 10 PMD 10 RS-3 RS-2 RS-3 C1-1 RT-4 RS-3 PMD 10 RS-3 PMD 10 RT-4 RS-3 | 33 AVONDALE 33 AVONDALE 33 ALBANY PARK 34 WEST PULLMAN 34 WEST PULLMAN 34 WEST PULLMAN 34 ROSELAND 34 WEST PULLMAN 34 MORGAN PARK 34 ROSELAND 34 WEST PULLMAN | Unverified - Unverified - Unverified - Unverified - Unverified - Verified - Verified - Verified - Verified - Verified - Verified - Unverified - | - 11/30/1982 - 7/10/2002 - 6/2/2010 - |
| 14-31-112-001-0000 13-24-402-002-0000 13-12-402-002-0000 13-12-316-033-0000 25-29-203-002-0000 25-28-101-033-0000 25-12-20-047-0000 25-28-101-033-0000 25-28-116-015-0000 25-28-116-015-0000 25-28-116-015-0000 25-29-209-036-0000 25-28-101-0407-00000 25-28-101-040-00000 25-28-101-040-000000000000000000000000000000 | 2346 W PALMER ST 2554 W BELMONT AVE 3012 N ALBANY AVE 4815 N SACRAMENTO AVE 915 W 120TH ST 12130 5 GREEN ST 11934 S UNION AVE 334 W 104TH PL 147 W 118TH ST 12137 S HALSTED ST 11119 S ASHLAND AVE 321 W 111TH PL 850 W 122ND ST 342 W 110TH PL 12111 5 GREEN ST 640 W 120TH ST 11928 S STEWART AVE 12020 S LOWE AVE | Owned by City | POS-1 RS-3 RM-5 PMD 10 PMD 10 RS-3 RS-2 RS-3 C1-1 RT-4 RS-3 PMD 10 RS-3 PMD 10 RS-3 RS-3 RS-3 | 33 AVONDALE 33 AVONDALE 33 ALBANY PARK 34 WEST PULLMAN 34 WEST PULLMAN 34 ROSELAND 34 WEST PULLMAN | Unverified - Unverified - Unverified - Unverified - Unverified - Verified - Verified - Verified - Verified - Verified - Verified - Unverified - | 11/30/1982 - 7/10/2002 - 6/2/2010 - 5/24/2013 - |
| 14-31-112-001-0000 13-24-402-002-0000 16-12-111-008-0000 13-12-316-033-0000 25-29-203-002-0000 25-28-101-033-0000 25-18-206-036-0000 25-21-426-001-0000 25-28-116-015-0000 25-21-204-007-0000 25-21-204-007-0000 25-21-204-007-0000 25-28-110-013-0000 25-28-110-013-0000 25-28-110-030-0000 25-28-110-030-0000 25-28-110-030-0000 25-28-110-030-0000 25-28-110-030-0000 25-28-110-030-0000 25-28-110-030-0000 25-28-110-030-0000 25-28-110-030-0000 25-28-110-030-0000 | 2346 W PALMER ST 2554 W BELMONT AVE 3012 N ALBANY AVE 4815 N SACRAMENTO AVE 915 W 120TH ST 12130 S GREEN ST 11934 S UNION AVE 334 W 104TH PL 147 W 118TH ST 12137 S HALSTED ST 11119 S ASHLAND AVE 321 W 111TH PL 850 W 122ND ST 342 W 110TH PL 12111 S GREEN ST 640 W 120TH ST 11928 S STEWART AVE 12020 S LOWE AVE 12014 S LOWE AVE | Owned by City | POS-1 RS-3 RM-5 PMD 10 PMD 10 RS-3 RS-2 RS-3 CT-1 RT-4 RS-3 PMD 10 RS-3 PMD 10 RS-3 RS-3 RS-3 RS-3 RS-3 | 33 AVONDALE 33 AVONDALE 33 ALBANY PARK 34 WEST PULLMAN 34 WEST PULLMAN 34 ROSELAND 34 WEST PULLMAN 34 ROSELAND 34 WEST PULLMAN 34 MORGAN PARK 34 ROSELAND 34 WEST PULLMAN 34 ROSELAND 34 WEST PULLMAN 34 ROSELAND | Unverified - Unverified - Unverified - Unverified - Unverified - Verified - Verified - Verified - Verified - Verified - Verified - Unverified - | 11/30/1982 - 7/10/2002 - 6/2/2010 - 5/24/2013 - |
| 14-31-112-001-0000 13-24-402-002-0000 13-12-402-002-0000 13-12-316-033-0000 25-29-203-002-0000 25-28-101-033-0000 25-18-01-033-0000 25-18-10-033-0000 25-18-10-0000 25-28-116-015-0000 25-28-116-015-0000 25-29-209-036-0000 25-18-423-021-0000 25-28-107-030-0000 25-28-107-030-0000 25-28-107-030-0000 25-28-107-030-0000 25-28-107-030-0000 25-28-110-43-0000 25-28-110-43-0000 25-28-110-43-0000 25-16-215-017-0000 25-16-215-017-0000 | 2346 W PALMER ST 2554 W BELMONT AVE 3012 N ALBANY AVE 4815 N SACRAMENTO AVE 915 W 120TH ST 12130 5 GREEN ST 11934 S UNION AVE 334 W 104TH PL 147 W 118TH ST 12137 S HALSTED ST 11119 S ASHLAND AVE 321 W 111TH PL 850 W 122ND ST 342 W 110TH PL 12111 5 GREEN ST 640 W 120TH ST 11928 S STEWART AVE 12020 S LOWE AVE 12014 S LOWE AVE 10538 5 PERRY AVE 10555 P SPERRY AVE 311 W 106TH PL | Owned by City | POS-1 RS-3 RM-5 PMD 10 PMD 10 RS-3 RS-2 RS-3 C1-1 RT-4 RS-3 PMD 10 RT-4 RS-3 RS-3 RS-3 RS-3 RS-3 RS-3 RS-3 RS-3 | 33 AVONDALE 33 AVONDALE 33 ALBANY PARK 34 WEST PULLMAN 34 WEST PULLMAN 34 ROSELAND 34 WEST PULLMAN 34 ROSELAND 34 WEST PULLMAN 34 ROSELAND 34 ROSELAND 34 ROSELAND | Unverified - Unverified - Unverified - Unverified - Unverified - Verified - Verified - Verified - Verified - Verified - Verified - Unverified - | 11/30/1982 - 7/10/2002 - 6/2/2010 - 5/24/2013 - |
| 14-31-112-001-0000 13-24-402-002-0000 13-12-316-033-0000 25-29-203-002-0000 25-28-101-033-0000 25-28-101-033-0000 25-28-101-033-0000 25-28-116-015-0000 25-28-116-015-0000 25-28-209-036-0000 25-28-209-036-0000 25-28-102-038-0000 25-28-102-038-0000 25-28-110-030-0000 25-28-110-030-0000 25-28-110-030-0000 25-28-110-030-0000 25-28-110-030-0000 25-28-110-031-00000 25-28-110-031-00000 25-28-110-031-00000 25-28-110-031-00000 25-28-110-031-00000 25-28-110-031-00000 25-28-110-031-00000 25-28-110-031-00000 25-28-110-031-00000 | 2346 W PALMER ST 2554 W BELMONT AVE 3012 N ALBANY AVE 4815 N SACRAMENTO AVE 915 W 120TH ST 12130 5 GREEN ST 11934 S UNION AVE 334 W 104TH PL 147 W 118TH ST 12137 S HALSTED ST 11119 S ASHLAND AVE 321 W 111TH PL 850 W 122ND ST 342 W 110TH PL 12111 5 GREEN ST 640 W 120TH ST 11928 S STEWART AVE 12020 S LOWE AVE 12014 S LOWE AVE 12038 S PERRY AVE | Owned by City | POS-1 RS-3 RM-5 PMD 10 PMD 10 RS-3 RS-2 RS-3 PMD 10 RS-3 PMD 10 RT-4 RS-3 RS-3 RS-3 RS-3 RS-3 RS-3 RS-3 | 33 AVONDALE 33 AVONDALE 33 ALBANY PARK 34 WEST PULLMAN 34 WEST PULLMAN 34 ROSELAND 34 WEST PULLMAN 34 ROSELAND | Unverified - Unverified - Unverified - Unverified - Unverified - Verified - Verified - Verified - Verified - Verified - Verified - Unverified - | 11/30/1982 - 7/10/2002 - 6/2/2010 - 5/24/2013 - |
| 14-31-112-001-0000 13-24-402-002-0000 13-12-316-033-0000 25-29-203-002-0000 25-28-101-033-0000 25-28-101-033-0000 25-28-101-033-0000 25-28-116-015-0000 25-28-116-015-0000 25-28-209-036-0000 25-28-209-036-0000 25-28-102-038-0000 25-28-102-038-0000 25-28-110-030-0000 25-28-110-030-0000 25-28-110-030-0000 25-28-110-030-0000 25-28-110-030-0000 25-16-211-030-0000 25-16-211-030-0000 25-16-211-030-0000 25-16-211-030-0000 25-16-211-030-0000 25-16-211-030-0000 25-16-211-030-0000 25-16-211-030-0000 25-16-211-030-0000 25-16-211-030-0000 25-16-211-030-0000 25-16-211-030-0000 25-16-211-030-0000 25-16-211-030-0000 25-16-211-030-0000 | 2346 W PALMER ST 2554 W BELMONT AVE 3012 N ALBANY AVE 4815 N SACRAMENTO AVE 915 W 120TH ST 12130 5 GREEN ST 11934 S UNION AVE 334 W 104TH PL 147 W 118TH ST 12137 S HALSTED ST 11119 S ASHLAND AVE 321 W 111TH PL 850 W 122ND ST 342 W 110TH PL 12111 5 GREEN ST 640 W 120TH ST 11928 S STEWART AVE 12020 S LOWE AVE 12014 S LOWE AVE 12038 S PERRY AVE 10555 S PERRY AVE 311 W 106TH PL 342 W 109TH ST 11340 S STEWART AVE | Owned by City | POS-1 RS-3 RM-5 PMD 10 PMD 10 RS-3 RS-2 RS-3 PMD 10 RS-3 PMD 10 RT-4 RS-3 RS-3 RS-3 RS-3 RS-3 RS-3 RS-3 RS-3 | 33 AVONDALE 33 AVONDALE 33 ALBANY PARK 34 WEST PULLMAN 34 WEST PULLMAN 34 ROSELAND 34 WEST PULLMAN 34 ROSELAND 34 ROSELAND 34 ROSELAND 34 ROSELAND 34 ROSELAND | Unverified - Unverified - Unverified - Unverified - Unverified - Verified - Verified - Verified - Verified - Verified - Verified - Unverified - | 11/30/1982 - 7/10/2002 - 6/2/2010 - 5/24/2013 - |
| 14-31-112-001-0000 13-24-402-002-0000 13-12-316-033-0000 25-29-203-002-0000 25-28-101-033-0000 25-28-101-033-0000 25-28-101-033-0000 25-28-116-015-0000 25-28-116-015-0000 25-29-209-036-0000 25-28-102-038-0000 25-28-102-038-0000 25-28-102-038-0000 25-28-102-038-0000 25-28-102-038-0000 25-28-102-038-0000 25-28-102-038-0000 25-28-102-038-0000 25-28-102-038-0000 25-28-102-038-0000 25-28-102-038-0000 25-28-102-038-0000 25-28-102-038-0000 25-28-102-038-0000 25-28-102-038-0000 25-28-102-038-0000 25-28-102-038-0000 25-28-102-038-0000 25-28-102-038-0000 25-28-102-038-0000 25-28-102-038-0000 25-28-102-038-0000 25-28-102-038-0000 25-28-102-038-0000 25-28-102-038-0000 25-28-102-038-0000 25-28-102-038-0000 | 2346 W PALMER ST 2554 W BELMONT AVE 3012 N ALBANY AVE 4815 N SACRAMENTO AVE 915 W 120TH ST 12130 S GREEN ST 11934 S UNION AVE 334 W 104TH PL 147 W 118TH ST 12137 S HALSTED ST 11119 S ASHLAND AVE 321 W 111TH PL 850 W 122ND ST 342 W 110TH PL 12111 S GREEN ST 640 W 120TH ST 11928 S STEWART AVE 12020 S LOWE AVE 12014 S LOWE AVE 10538 S PERRY AVE 10555 S PERRY AVE 131 W 106TH PL 342 W 109TH ST | Owned by City | POS-1 RS-3 RM-5 PMD 10 PMD 10 RS-3 RS-2 RS-3 C1-1 RT-4 RS-3 PMD 10 RS-3 PMD 10 RS-3 RS-3 RS-3 RS-3 RS-3 RS-3 RS-3 RS-3 | 33 AVONDALE 33 AVONDALE 33 ALBANY PARK 34 WEST PULLMAN 34 WEST PULLMAN 34 ROSELAND 34 WEST PULLMAN 34 ROSELAND 34 WEST PULLMAN 34 MORGAN PARK 34 ROSELAND 34 WEST PULLMAN 34 ROSELAND 34 WEST PULLMAN 34 ROSELAND 34 ROSELAND 34 ROSELAND 34 ROSELAND | Unverified - Unverified - Unverified - Unverified - Unverified - Verified - Verified - Verified - Verified - Verified - Verified - Unverified - | 11/30/1982 - 7/10/2002 - 6/2/2010 - 5/24/2013 - |
| 14-31-112-001-0000 13-24-402-002-0000 13-12-4102-002-0000 13-12-316-033-0000 25-29-203-002-0000 25-28-101-033-0000 25-28-101-033-0000 25-28-101-033-0000 25-28-116-015-0000 25-28-116-015-0000 25-28-116-015-0000 25-29-209-036-0000 25-28-102-004-0000 25-28-107-030-0000 25-28-107-030-0000 25-28-107-030-0000 25-28-107-030-0000 25-28-110-043-0000 25-28-110-043-0000 25-16-215-017-0000 25-16-215-017-0000 25-16-217-018-0000 25-16-117-018-0000 25-16-117-018-0000 25-16-117-018-0000 25-11-113-0027-00000 25-21-113-0027-00000 | 2346 W PALMER ST 2554 W BELMONT AVE 3012 N ALBANY AVE 4815 N SACRAMENTO AVE 915 W 120TH ST 12130 5 GREEN ST 11934 S UNION AVE 334 W 104TH PL 147 W 118TH ST 12137 S HALSTED ST 11119 S ASHLAND AVE 321 W 111TH PL 850 W 122ND ST 342 W 110TH PL 12111 5 GREEN ST 640 W 120TH ST 11928 S STEWART AVE 12020 S LOWE AVE 12038 S PERRY AVE 10555 S PERRY AVE 311 W 105TH PL 342 W 105TH PL 342 W 105TH PL 342 W 105TH ST 11405 S STEWART AVE | Owned by City | POS-1 RS-3 RM-5 PMD 10 PMD 10 RS-3 RS-2 RS-3 PMD 10 RT-4 RS-3 PMD 10 RT-4 RS-3 RS-3 RS-3 RS-3 RS-3 RS-3 RS-3 RS-3 | 33 AVONDALE 33 AVONDALE 33 ALBANY PARK 34 WEST PULLMAN 34 WEST PULLMAN 34 ROSELAND 34 WEST PULLMAN 34 ROSELAND | Unverified - Unverified - Unverified - Unverified - Unverified - Verified - Verified - Verified - Verified - Verified - Verified - Unverified - | 11/30/1982 - 7/10/2002 - 6/2/2010 - 5/24/2013 - |
| 14-31-112-001-0000 13-24-402-002-0000 13-12-316-033-0000 25-29-203-002-0000 25-28-101-033-0000 25-28-101-033-0000 25-28-101-033-0000 25-28-116-015-0000 25-28-116-015-0000 25-28-116-015-0000 25-28-104-007-0000 25-29-209-036-0000 25-28-102-038-0000 25-28-102-038-0000 25-28-110-030-0000 25-28-110-030-0000 25-28-110-030-0000 25-28-110-030-0000 25-28-110-030-0000 25-28-110-030-0000 25-28-110-030-0000 25-28-110-030-0000 25-28-110-030-0000 25-28-110-030-0000 25-28-110-030-0000 25-21-130-00000 25-21-130-000000 25-21-130-0000000 25-21-130-002-00000 25-21-130-002-00000 25-21-130-00000000000000000000000000000000 | 2346 W PALMER ST 2554 W BELMONT AVE 3012 N ALBANY AVE 4815 N SACRAMENTO AVE 915 W 120TH ST 12130 5 GREEN ST 11934 S UNION AVE 334 W 104TH PL 147 W 118TH ST 12137 5 HALSTED ST 11119 5 ASHLAND AVE 321 W 111TH PL 850 W 122ND ST 342 W 110TH PL 12111 5 GREEN ST 640 W 120TH ST 11928 S STEWART AVE 12020 5 LOWE AVE 12014 S LOWE AVE 12014 S LOWE AVE 10538 5 PERRY AVE 311 W 105TH PL 342 W 109TH ST 11340 5 STEWART AVE 11405 S NORMAL AVE 1419 W 113TH PL | Owned by City | POS-1 RS-3 RM-5 PMD 10 PMD 10 RS-3 RS-2 RS-3 PMD 10 RS-3 PMD 10 RS-3 RS-3 RS-3 RS-3 RS-3 RS-3 RS-3 RS-2 RS-3 RS-2 RS-3 | 33 AVONDALE 33 AVONDALE 33 AVONDALE 34 AVONDALE 34 WEST PULLMAN 34 ROSELAND | Unverified - Unverified - Unverified - Unverified - Unverified - Verified - Unverified - | 11/30/1982 - 7/10/2002 - 6/2/2010 - 5/24/2013 - |
| 14-31-112-001-0000 13-24-402-002-0000 13-12-4102-002-0000 13-12-316-033-0000 25-29-203-002-0000 25-28-101-033-0000 25-18-01-033-0000 25-18-10-033-0000 25-18-10-033-0000 25-18-10-033-0000 25-28-116-015-0000 25-28-116-015-0000 25-29-209-036-0000 25-18-10-004-0000 25-28-102-004-0000 25-28-107-030-0000 25-28-107-030-0000 25-28-103-0000 25-28-103-0000 25-28-103-0000 25-28-110-030-0000 25-16-214-041-0000 25-16-215-017-0000 25-16-215-017-0000 25-16-115-017-0000 25-11-310-000000 25-21-130-000000 25-21-130-00000000000000000000000000000000 | 2346 W PALMER ST 2554 W BELMONT AVE 3012 N ALBANY AVE 4815 N SACRAMENTO AVE 915 W 120TH ST 12130 5 GREEN ST 11934 S UNION AVE 334 W 104TH PL 147 W 118TH ST 12137 S HALSTED ST 11119 S ASHLAND AVE 321 W 111TH PL 850 W 122ND ST 342 W 110TH PL 12111 5 GREEN ST 640 W 120TH ST 11928 S STEWART AVE 12020 S LOWE AVE 12038 S PERRY AVE 10555 S PERRY AVE 311 W 105TH PL 342 W 105TH ST 11340 S STEWART AVE 11140 S S STEWART AVE 11410 S S S GLENROY AVE 327 W 105TH ST | Owned by City | POS-1 RS-3 RM-5 PMD 10 PMD 10 RS-3 RS-2 RS-3 PMD 10 RT-4 RS-3 PMD 10 RT-4 RS-3 RS-3 RS-3 RS-3 RS-3 RS-3 RS-2 RS-3 RS-2 RS-2 RS-3 RS-2 RS-3 | 33 AVONDALE 33 AVONDALE 33 ALBANY PARK 34 WEST PULLMAN 34 WEST PULLMAN 34 ROSELAND 34 WEST PULLMAN 34 ROSELAND 35 WEST PULLMAN 36 MORGAN PARK 37 ROSELAND 38 WEST PULLMAN 39 WEST PULLMAN 30 WEST PULLMAN 30 WEST PULLMAN 31 WEST PULLMAN 32 WEST PULLMAN 33 WEST PULLMAN 34 WEST PULLMAN 34 WEST PULLMAN 35 WEST PULLMAN 36 WEST PULLMAN 37 WEST PULLMAN 38 WEST PULLMAN 39 WEST PULLMAN 30 WEST PULLMAN 30 WEST PULLMAN 31 WEST PULLMAN 32 WEST PULLMAN 33 ROSELAND 34 ROSELAND | Unverified - Unverified - Unverified - Unverified - Unverified - Verified - Verified - Verified - Verified - Verified - Verified - Unverified - | 11/30/1982 - 7/10/2002 - 6/2/2010 - 5/24/2013 - |
| 14-31-112-001-0000 13-24-402-002-0000 13-12-316-033-0000 25-29-203-002-0000 25-28-101-033-0000 25-28-101-033-0000 25-28-101-033-0000 25-28-116-015-0000 25-28-116-015-0000 25-29-209-036-0000 25-29-209-036-0000 25-28-102-038-0000 25-28-102-038-0000 25-28-102-038-0000 25-28-110-030-0000 25-28-110-030-0000 25-28-110-030-0000 25-28-110-030-0000 25-28-110-030-0000 25-28-110-030-0000 25-28-110-030-0000 25-28-110-030-0000 25-16-215-017-00000 25-16-215-017-00000 25-16-215-017-00000 25-16-115-017-00000 25-16-115-017-00000 25-16-115-017-00000 25-16-115-017-00000 25-16-115-017-00000 25-16-115-017-00000 25-16-115-017-00000 25-16-115-017-00000 25-16-115-017-00000 25-16-115-017-00000 25-16-115-017-00000 25-16-115-017-00000 25-16-115-017-00000 25-16-115-017-00000 25-16-115-017-00000 | 2346 W PALMER ST 2554 W BELMONT AVE 3012 N ALBANY AVE 4815 N SACRAMENTO AVE 915 W 120TH ST 12130 S GREEN ST 11934 S UNION AVE 334 W 104TH PL 147 W 118TH ST 12137 S HALSTED ST 11119 S ASHLAND AVE 321 W 111TH PL 850 W 122ND ST 342 W 10TH PL 12111 S GREEN ST 640 W 120TH ST 11928 S STEWART AVE 12020 S LOWE AVE 12014 S LOWE AVE 12014 S LOWE AVE 10538 S PERRY AVE 311 W 106TH PL 342 W 109TH ST 11340 S STEWART AVE 11405 S NORMAL AVE 1419 W 113TH PL 10757 S GLENROY AVE 327 W 109TH ST | Owned by City | POS-1 RS-3 RM-5 PMD 10 PMD 10 RS-3 RS-2 RS-3 PMD 10 RS-3 PMD 10 RS-3 RS-3 RS-3 RS-3 RS-3 RS-3 RS-3 RS-2 RS-3 RS-2 RS-3 | 33 AVONDALE 33 AVONDALE 33 AVONDALE 34 WEST PULLMAN 34 WEST PULLMAN 34 ROSELAND 34 WEST PULLMAN 34 ROSELAND 35 WEST PULLMAN 36 MORGAN PARK 37 ROSELAND 38 WEST PULLMAN 39 WEST PULLMAN 30 WEST PULLMAN 30 WEST PULLMAN 31 WEST PULLMAN 32 WEST PULLMAN 33 WEST PULLMAN 34 WEST PULLMAN 34 WEST PULLMAN 35 WEST PULLMAN 36 WEST PULLMAN 37 WEST PULLMAN 38 WEST PULLMAN 39 WEST PULLMAN 30 WEST PULLMAN 30 WEST PULLMAN 31 WEST PULLMAN 32 WEST PULLMAN 33 WEST PULLMAN 34 WEST PULLMAN 34 ROSELAND 35 ROSELAND 36 ROSELAND 37 ROSELAND 38 MORGAN PARK 39 MORGAN PARK 31 MORGAN PARK 31 ROSELAND 31 ROSELAND 31 ROSELAND 32 ROSELAND 33 ROSELAND 34 ROSELAND | Unverified - Unverified - Unverified - Unverified - Unverified - Verified - Partially Verified - Verified - Verified - Verified - Verified - Unverified - | 11/30/1982 - 7/10/2002 - 6/2/2010 - 5/24/2013 - |
| 14-31-112-001-0000 13-24-402-002-0000 13-12-4102-002-0000 13-12-316-033-0000 25-29-203-002-0000 25-28-101-033-0000 25-18-01-033-0000 25-18-10-033-0000 25-18-10-033-0000 25-18-10-033-0000 25-28-116-015-0000 25-28-116-015-0000 25-29-209-036-0000 25-18-10-004-0000 25-28-102-004-0000 25-28-107-030-0000 25-28-107-030-0000 25-28-103-0000 25-28-103-0000 25-28-103-0000 25-28-110-030-0000 25-16-214-041-0000 25-16-215-017-0000 25-16-215-017-0000 25-16-115-017-0000 25-11-310-000000 25-21-130-000000 25-21-130-00000000000000000000000000000000 | 2346 W PALMER ST 2554 W BELMONT AVE 3012 N ALBANY AVE 4815 N SACRAMENTO AVE 915 W 120TH ST 12130 5 GREEN ST 11934 S UNION AVE 334 W 104TH PL 147 W 118TH ST 12137 S HALSTED ST 11119 S ASHLAND AVE 321 W 111TH PL 850 W 122ND ST 342 W 110TH PL 12111 5 GREEN ST 640 W 120TH ST 11928 S STEWART AVE 12020 S LOWE AVE 12038 S PERRY AVE 10555 S PERRY AVE 311 W 105TH PL 342 W 105TH ST 11340 S STEWART AVE 11140 S S STEWART AVE 11410 S S S GLENROY AVE 327 W 105TH ST | Owned by City | POS-1 RS-3 RM-5 PMD 10 PMD 10 RS-3 RS-2 RS-3 PMD 10 RS-3 PMD 10 RS-3 PMD 10 RS-3 RS-3 RS-3 RS-3 RS-2 RS-2 RS-2 RS-3 RS-2 RS-3 RS-3 RS-2 RS-3 RS-3 RS-2 RS-3 RS-3 RS-3 RS-3 RS-3 RS-3 RS-3 RS-3 | 33 AVONDALE 33 AVONDALE 33 AVONDALE 34 AVONDALE 34 AVONDALE 34 MEST PULLMAN 34 WEST PULLMAN 36 WEST PULLMAN 37 WEST PULLMAN 38 WEST PULLMAN 39 WEST PULLMAN 30 WEST PULLMAN 30 WEST PULLMAN 31 WEST PULLMAN 32 WEST PULLMAN 34 WEST PULLMAN 34 ROSELAND | Unverified - Unverified - Unverified - Unverified - Unverified - Verified - Verified - Verified - Verified - Verified - Verified - Unverified - | 11/30/1982 - 7/10/2002 - 6/2/2010 - 5/24/2013 - |
| 14-31-112-001-0000 13-24-402-002-0000 13-12-4102-002-0000 13-12-316-033-0000 25-29-203-002-0000 25-28-101-033-0000 25-12-86-001-0000 25-18-10-1033-0000 25-18-10-1033-0000 25-18-10-1033-0000 25-18-10-1033-0000 25-18-10-10-10000 25-29-209-036-0000 25-18-10-040-0000 25-28-102-004-0000 25-28-107-030-0000 25-28-107-030-0000 25-28-103-030-0000 25-28-103-030-0000 25-28-103-030-0000 25-28-103-030-0000 25-28-103-030-0000 25-18-10-10-10-10-10-10-10-10-10-10-10-10-10- | 2346 W PALMER ST 2554 W BELMONT AVE 3012 N ALBANY AVE 4815 N SACRAMENTO AVE 915 W 120TH ST 12130 5 GREEN ST 11934 S UNION AVE 334 W 104TH PL 147 W 118TH ST 12137 S HALSTED ST 11119 S ASHLAND AVE 321 W 111TH PL 850 W 122ND ST 342 W 110TH PL 12111 5 GREEN ST 640 W 120TH ST 11928 S STEWART AVE 12020 S LOWE AVE 12038 S PERRY AVE 10555 S PERRY AVE 311 W 105TH PL 342 W 105TH ST 11440 S STEWART AVE 11455 S NORMAL AVE 1419 W 113TH PL 10757 S GLENROY AVE 327 W 105TH ST 10917 S WENTWORTH AVE 29 W 112TH ST 10840 S BISHOP ST | Owned by City | POS-1 RS-3 RM-5 PMD 10 PMD 10 RS-3 RS-2 RS-3 RS-2 RS-3 PMD 10 RT-4 RS-3 PMD 10 RT-4 RS-3 RS-3 RS-3 RS-3 RS-3 RS-2 RS-3 RS-2 RS-2 RS-2 RS-2 RS-2 RS-2 RS-2 RS-3 RS-3 RS-3 RS-3 RS-3 RS-3 RS-3 RS-3 | 33 AVONDALE 33 AVONDALE 33 ALBANY PARK 34 WEST PULLMAN 34 WEST PULLMAN 34 ROSELAND 34 WEST PULLMAN 34 ROSELAND 35 WEST PULLMAN 36 MORGAN PARK 37 ROSELAND 38 WEST PULLMAN 39 WEST PULLMAN 30 WEST PULLMAN 30 WEST PULLMAN 31 WEST PULLMAN 32 WEST PULLMAN 33 WEST PULLMAN 34 WEST PULLMAN 34 WEST PULLMAN 36 WEST PULLMAN 37 WEST PULLMAN 38 ROSELAND 39 ROSELAND 30 ROSELAND 31 ROSELAND 31 ROSELAND 32 ROSELAND 33 ROSELAND 34 ROSELAND 34 ROSELAND 35 ROSELAND 36 ROSELAND 37 ROSELAND 38 ROSELAND 39 ROSELAND 31 ROSELAND 31 ROSELAND 31 ROSELAND 32 ROSELAND 33 ROSELAND 34 ROSELAND 35 ROSELAND 36 ROSELAND 37 ROSELAND 38 ROSELAND 38 ROSELAND 39 ROSELAND 31 ROSELAND 31 ROSELAND 31 ROSELAND 32 ROSELAND 33 ROSELAND 34 ROSELAND 34 ROSELAND 35 ROSELAND 36 ROSELAND 37 ROSELAND 38 ROSELAND 38 ROSELAND | Unverified - Unverified - Unverified - Unverified - Unverified - Verified - Partially Verified - Verified - Verified - Verified - Verified - Unverified - | 11/30/1982 - 7/10/2002 - 6/2/2010 - 5/24/2013 - |
| 14-31-112-001-0000 13-24-402-002-0000 13-12-316-033-0000 25-29-203-002-0000 25-28-101-038-0000 25-28-101-038-0000 25-28-101-038-0000 25-28-101-038-0000 25-28-116-015-0000 25-28-116-015-0000 25-29-209-036-0000 25-28-102-0000 25-28-102-0000 25-28-102-038-0000 25-28-102-038-0000 25-28-102-038-0000 25-28-101-038-0000 25-28-101-038-0000 25-28-110-038-0000 25-28-110-038-0000 25-28-110-038-0000 25-28-110-038-0000 25-28-110-038-0000 25-28-110-038-0000 25-28-110-038-0000 25-16-217-018-0000 25-16-217-018-0000 25-16-217-018-0000 25-16-117-018-0000 25-16-117-018-0000 25-16-117-018-0000 25-11-130-001000 25-11-130-001000 25-11-130-001000 25-11-130-001000 25-11-130-001000 25-11-130-001000 25-11-130-001000 25-11-130-001000 25-11-130-001000 25-11-130-001000 25-11-130-0010000 25-11-130-001000 25-11-130-001000 25-11-130-001000 25-11-130-0010000 25-11-130-0010000 25-11-130-0010000 | 2346 W PALMER ST 2554 W BELMONT AVE 3012 N ALBANY AVE 4815 N SACRAMENTO AVE 915 W 120TH ST 12130 S GREEN ST 11934 S UNION AVE 334 W 104TH PL 147 W 118TH ST 12137 S HALSTED ST 11119 S ASHLAND AVE 321 W 111TH PL 850 W 122ND ST 342 W 110TH PL 12111 S GREEN ST 640 W 120TH ST 11928 S STEWART AVE 12020 S LOWE AVE 12014 S LOWE AVE 12014 S LOWE AVE 12014 S LOWE AVE 11038 S PERRY AVE 311 W 105TH PL 342 W 109TH ST 11340 S STEWART AVE 1419 W 113TH PL 10757 S GLENROY AVE 327 W 109TH ST 10917 S WENTWORTH AVE 29 W 112TH ST 10840 S BISHOP ST 328 W 110TH PL | Owned by City | POS-1 RS-3 RM-5 PMD 10 PMD 10 RS-3 RS-2 RS-3 C1-1 RT-4 RS-3 PMD 10 RS-3 PMD 10 RS-3 PMD 10 RS-3 RS-3 RS-3 RS-3 RS-3 RS-3 RS-2 RS-2 RS-2 RS-2 RS-2 RS-2 RS-2 RS-3 RS-3 RS-3 RS-3 RS-3 RS-3 RS-3 RS-3 | 33 AVONDALE 33 AVONDALE 33 AVONDALE 34 WEST PULLMAN 34 WEST PULLMAN 34 ROSELAND 34 WEST PULLMAN 34 ROSELAND 35 WEST PULLMAN 36 MORGAN PARK 37 ROSELAND 38 WEST PULLMAN 39 WEST PULLMAN 30 WEST PULLMAN 30 WEST PULLMAN 31 WEST PULLMAN 32 WEST PULLMAN 33 WEST PULLMAN 34 WEST PULLMAN 34 WEST PULLMAN 35 WEST PULLMAN 36 WEST PULLMAN 37 WEST PULLMAN 38 WEST PULLMAN 39 WEST PULLMAN 30 WEST PULLMAN 30 WEST PULLMAN 31 WEST PULLMAN 32 WEST PULLMAN 33 ROSELAND 34 ROSELAND 34 ROSELAND 35 ROSELAND 36 ROSELAND 37 ROSELAND 38 ROSELAND 39 ROSELAND 30 ROSELAND 31 ROSELAND 31 ROSELAND 32 ROSELAND 33 ROSELAND 34 ROSELAND 34 ROSELAND 35 ROSELAND 36 ROSELAND 37 ROSELAND 38 ROSELAND 39 ROSELAND 30 ROSELAND 31 ROSELAND 31 ROSELAND 32 ROSELAND 33 ROSELAND 34 ROSELAND 34 ROSELAND | Unverified Unverified Unverified Unverified Unverified Verified Verified Verified Verified Verified Verified Unverified U | 11/30/1982 - 7/10/2002 - 6/2/2010 - 5/24/2013 - |
| 14-31-112-001-0000 13-24-402-002-0000 13-12-4102-002-0000 13-12-316-033-0000 25-29-203-002-0000 25-28-101-033-0000 25-28-101-033-0000 25-28-101-033-0000 25-28-116-015-0000 25-28-116-015-0000 25-29-209-036-0000 25-29-209-036-0000 25-28-102-030-0000 25-28-102-030-0000 25-28-102-030-0000 25-28-102-030-0000 25-28-102-030-0000 25-28-110-030-0000 25-28-110-030-0000 25-28-110-030-0000 25-28-110-030-0000 25-28-110-030-0000 25-16-217-018-0000 25-16-217-018-0000 25-16-217-018-0000 25-16-217-018-0000 25-16-217-018-0000 25-16-217-018-0000 25-16-217-018-0000 25-16-217-018-0000 25-16-217-018-0000 25-16-217-018-0000 25-16-217-018-0000 25-16-217-018-0000 25-16-217-018-0000 25-16-217-018-0000 25-16-217-018-0000 25-16-217-018-0000 25-16-217-018-0000 25-16-415-012-0000 25-16-415-012-0000 25-16-415-012-0000 25-16-417-005-0000 25-16-417-005-0000 25-16-423-027-0000 25-16-423-027-0000 25-16-423-027-0000 | 2346 W PALMER ST 2554 W BELMONT AVE 3012 N ALBANY AVE 4815 N SACRAMENTO AVE 915 W 120TH ST 12130 5 GREEN ST 11934 S UNION AVE 334 W 104TH PL 147 W 118TH ST 12137 5 HALSTED ST 11119 5 ASHLAND AVE 321 W 111TH PL 850 W 122ND ST 342 W 110TH PL 12111 5 GREEN ST 640 W 120TH ST 11928 S STEWART AVE 12020 S LOWE AVE 12014 S LOWE AVE 12014 S LOWE AVE 10538 S PERRY AVE 10555 S PERRY AVE 311 W 106TH PL 342 W 109TH ST 11340 S STEWART AVE 11405 S NORMAL AVE 1419 W 113TH PL 10757 S GLENROY AVE 327 W 109TH ST 10917 S WENTWORTH AVE 29 W 112TH ST 10840 S BISHOP ST 328 W 110TH PL 253 W 110TH PL | Owned by City | POS-1 RS-3 RM-5 PMD 10 PMD 10 RS-3 RS-2 RS-3 PMD 10 RS-3 PMD 10 RS-3 PMD 10 RT-4 RS-3 RS-3 RS-3 RS-2 RS-2 RS-2 RS-2 RS-2 RS-2 RS-2 RS-2 | 33 AVONDALE 33 AVONDALE 33 AVONDALE 34 AVONDALE 34 AVONDALE 34 MEST PULLMAN 34 WEST PULLMAN 36 WEST PULLMAN 37 WEST PULLMAN 38 WEST PULLMAN 39 WEST PULLMAN 30 WEST PULLMAN 30 WEST PULLMAN 31 WEST PULLMAN 32 WEST PULLMAN 34 WEST PULLMAN 34 WEST PULLMAN 34 WEST PULLMAN 35 WEST PULLMAN 36 WEST PULLMAN 37 WEST PULLMAN 38 WEST PULLMAN 39 WEST PULLMAN 30 WEST PULLMAN 30 WEST PULLMAN 31 WEST PULLMAN 32 WEST PULLMAN 34 WEST PULLMAN 34 ROSELAND 34 ROSELAND 34 MORGAN PARK 34 MORGAN PARK 34 ROSELAND | Unverified Unverified Unverified Unverified Unverified Verified Verified Verified Verified Verified Unverified | 11/30/1982 - 7/10/2002 - 6/2/2010 - 5/24/2013 - |
| 14-31-112-001-0000 13-24-402-002-0000 13-12-316-033-0000 25-29-203-002-0000 25-28-101-033-0000 25-28-101-033-0000 25-28-101-033-0000 25-28-101-035-0000 25-28-101-035-0000 25-28-101-035-0000 25-28-101-035-0000 25-28-101-035-0000 25-28-101-035-0000 25-28-101-035-0000 25-28-101-035-0000 25-28-101-035-0000 25-28-101-035-0000 25-28-101-035-0000 25-28-101-035-0000 25-28-101-035-0000 25-28-101-035-0000 25-28-101-035-0000 25-101-035-0000 25-101-035-0000 25-101-035-00000 25-101-035-00000 25-101-035-00000 25-101-035-00000 25-101-035-000000 25-101-035-000000 25-101-035-000000000000000000000000000000 | 2346 W PALMER ST 2554 W BELMONT AVE 3012 N ALBANY AVE 4815 N SACRAMENTO AVE 915 W 120TH ST 12130 S GREEN ST 11934 S UNION AVE 334 W 104TH PL 147 W 118TH ST 12137 S HALSTED ST 11119 S ASHLAND AVE 321 W 111TH PL 850 W 122ND ST 342 W 110TH PL 12111 S GREEN ST 640 W 120TH ST 11298 S STEWART AVE 12020 S LOWE AVE 12014 S LOWE AVE 12014 S LOWE AVE 10538 S PERRY AVE 10555 S PERRY AVE 111340 S STEWART AVE 11405 S STEWART AVE 119 W 113TH PL 10757 S GLENROY AVE 327 W 109TH ST 10940 S BISHOP ST 328 W 110TH PL 253 W 110TH PL 253 W 110TH PL | Owned by City | POS-1 RS-3 RM-5 PMD 10 PMD 10 RS-3 RS-2 RS-3 RS-3 PMD 10 RT-4 RS-3 PMD 10 RT-4 RS-3 RS-3 RS-3 RS-3 RS-3 RS-2 RS-2 RS-2 RS-2 RS-2 RS-2 RS-2 RS-2 | 33 AVONDALE 33 AVONDALE 33 ALBANY PARK 34 WEST PULLMAN 34 WEST PULLMAN 34 WEST PULLMAN 34 ROSELAND 34 WEST PULLMAN 34 ROSELAND 36 ROSELAND 37 ROSELAND 38 ROSELAND 39 ROSELAND 31 ROSELAND 31 ROSELAND 31 ROSELAND 32 ROSELAND 33 ROSELAND 34 ROSELAND 34 ROSELAND 35 ROSELAND 36 ROSELAND 37 ROSELAND 38 ROSELAND 38 ROSELAND 39 ROSELAND 30 ROSELAND 31 ROSELAND | Unverified Unverified Unverified Unverified Unverified Verified Verified Verified Verified Unverified Unverifi | 11/30/1982 - 7/10/2002 - 6/2/2010 - 5/24/2013 - |
| 14-31-112-001-0000 13-24-402-002-0000 13-12-316-033-0000 25-29-203-002-0000 25-28-101-033-0000 25-28-101-033-0000 25-28-101-033-0000 25-28-101-033-0000 25-28-116-015-0000 25-28-116-015-0000 25-28-116-015-0000 25-29-209-036-0000 25-28-102-0000 25-28-102-038-0000 25-28-102-038-0000 25-28-102-038-0000 25-28-102-038-0000 25-28-102-038-0000 25-28-110-030-0000 25-28-110-030-0000 25-28-110-030-0000 25-28-110-030-0000 25-16-215-017-0000 25-16-215-017-0000 25-16-215-017-0000 25-16-215-017-0000 25-11-30-02-0000 25-21-113-012-00000 25-21-113-012-00000 25-21-113-012-00000 25-21-113-012-00000 25-16-415-012-00000 25-16-415-012-00000 25-16-415-012-00000 25-16-415-012-00000 25-16-415-012-00000 25-16-415-012-00000 25-16-415-012-00000 25-16-415-012-00000 25-16-415-012-00000 25-16-428-027-00000 25-17-309-013-00000 25-16-428-027-00000 25-17-328-031-00000 25-17-328-031-00000 | 2346 W PALMER ST 2554 W BELMONT AVE 3012 N ALBANY AVE 4815 N SACRAMENTO AVE 915 W 120TH ST 12130 S GREEN ST 11934 S UNION AVE 334 W 104TH PL 147 W 118TH ST 12137 S HALSTED ST 11119 S ASHLAND AVE 321 W 111TH PL 850 W 122ND ST 342 W 110TH PL 12111 S GREEN ST 640 W 120TH ST 11928 S STEWART AVE 12020 S LOWE AVE 12014 S LOWE AVE 12014 S LOWE AVE 12014 S LOWE AVE 11340 S STEWART AVE 11410 S NORMAL AVE 1419 W 113TH PL 10757 S GLENROY AVE 327 W 109TH ST 10917 S WENTWORTH AVE 29 W 112TH ST 10840 S BISHOP ST 328 W 110TH PL 253 W 110TH FT 1419 W 111TH FT 1419 NORTH ST 1419 W 111TH FT 1640 S BISHOP ST 328 W 110TH FT 1419 W 110TH ST | Owned by City | POS-1 RS-3 RM-5 PMD 10 PMD 10 RS-3 RS-2 RS-3 PMD 10 RT-4 RS-3 PMD 10 RT-4 RS-3 RS-3 RS-3 RS-3 RS-3 RS-3 RS-2 RS-2 RS-4 RS-3 RS-3 RS-3 RS-3 RS-3 RS-3 RS-3 RS-3 | 33 AVONDALE 33 AVONDALE 33 AVONDALE 34 AVONDALE 34 AVONDALE 34 AVONDALE 34 WEST PULLMAN 34 ROSELAND 36 ROSELAND 37 ROSELAND 38 ROSELAND 39 ROSELAND 39 ROSELAND 30 ROSELAND 31 ROSELAND 31 ROSELAND 32 ROSELAND 34 ROSELAND 36 ROSELAND 36 ROSELAND | Unverified Unverified Unverified Unverified Unverified Verified Verified Verified Verified Verified Unverified | 11/30/1982 - 7/10/2002 - 6/2/2010 - 5/24/2013 - |
| 14-31-112-001-0000 13-24-402-002-0000 13-12-4102-002-0000 13-12-316-033-0000 25-29-203-002-0000 25-28-101-033-0000 25-16-206-036-0000 25-28-101-033-0000 25-18-101-0000 25-28-116-015-0000 25-28-116-015-0000 25-29-209-036-0000 25-16-423-021-0000 25-28-102-038-0000 25-28-107-030-0000 25-28-110-030-0000 25-28-110-030-0000 25-28-110-030-0000 25-28-110-030-0000 25-28-110-030-0000 25-28-110-030-0000 25-16-214-041-0000 25-16-214-041-0000 25-16-214-041-0000 25-16-214-041-0000 25-16-215-017-0000 25-16-130-0000 25-11-300-00000 25-11-300-00000 25-11-300-00000 25-11-300-00000 25-11-300-00000 25-11-300-00000 25-11-300-00000 25-11-300-00000 25-11-300-00000 25-11-300-00000 25-11-300-00000 25-11-300-00000 25-11-300-00000 25-11-300-00000 25-11-300-00000 25-11-300-00000 25-11-328-031-00000 25-16-415-000000 25-16-200-000000 25-16-500-0000000000000000000000000000000 | 2346 W PALMER ST 2554 W BELMONT AVE 3012 N ALBANY AVE 4815 N SACRAMENTO AVE 915 W 120TH ST 12130 5 GREEN ST 11934 S UNION AVE 334 W 104TH PL 147 W 118TH ST 12137 5 HALSTED ST 11119 5 ASHLAND AVE 321 W 111TH PL 850 W 122ND ST 342 W 110TH PL 12111 5 GREEN ST 640 W 120TH ST 11928 S STEWART AVE 12020 S LOWE AVE 12014 S LOWE AVE 12014 S LOWE AVE 12014 S LOWE AVE 10555 S PERRY AVE 311 W 106TH PL 342 W 109TH ST 11340 S STEWART AVE 11405 S NORMAL AVE 1419 W 113TH PL 10757 S GLENROY AVE 327 W 109TH ST 10917 S WENTWORTH AVE 29 W 112TH ST 10840 S BISHOP ST 328 W 110TH PL 253 W 110TH PL 253 W 110TH ST 1419 W 110TH ST 330 W 105TH ST 1419 W 110TH ST 348 W 105TH ST | Owned by City | POS-1 RS-3 RM-5 PMD 10 PMD 10 RS-3 RS-2 RS-3 PMD 10 RS-3 PMD 10 RT-4 RS-3 PMD 10 RT-4 RS-3 RS-2 RS-2 RS-2 RS-2 RS-2 RS-2 RS-2 RS-2 | 33 AVONDALE 33 AVONDALE 33 AVONDALE 34 AVONDALE 34 AVONDALE 34 AVONDALE 34 WEST PULLMAN 34 ROSELAND 34 ROSELAND 34 ROSELAND 34 MORGAN PARK 34 MORGAN PARK 34 ROSELAND | Unverified Unverified Unverified Unverified Verified Verified Verified Verified Verified Verified Unverified U | 11/30/1982 - 7/10/2002 - 6/2/2010 - 5/24/2013 - |
| 14-31-112-001-0000 13-24-402-002-0000 13-12-316-033-0000 25-29-203-002-0000 25-29-209-047-0000 25-28-101-033-0000 25-28-101-033-0000 25-28-101-035-0000 25-28-101-035-0000 25-28-116-015-0000 25-28-116-015-0000 25-29-209-036-0000 25-28-102-038-0000 25-28-102-038-0000 25-28-102-038-0000 25-28-102-038-0000 25-28-110-030-0000 25-28-110-030-0000 25-28-110-030-0000 25-28-110-030-0000 25-28-110-030-0000 25-28-110-030-0000 25-11-302-00000 25-16-215-017-0000 25-16-215-017-0000 25-16-215-017-0000 25-16-117-018-0000 25-11-302-009-0000 25-11-302-009-0000 25-11-318-010-0000 25-16-417-015-0000 25-16-417-015-00000 25-16-417-015-00000 25-16-417-015-00000 25-16-417-015-00000 25-16-417-015-00000 25-16-417-015-00000 25-16-417-015-00000 25-16-417-015-00000 25-16-417-015-00000 25-16-417-015-00000 25-16-417-015-00000 25-16-417-015-00000 25-16-417-015-00000 25-16-417-000000 25-16-417-000000 25-16-417-00000000000000000000000000000000000 | 2346 W PALMER ST 2554 W BELMONT AVE 3012 N ALBANY AVE 4815 N SACRAMENTO AVE 915 W 120TH ST 12130 S GREEN ST 11934 S UNION AVE 334 W 104TH PL 147 W 118TH ST 12137 S HALSTED ST 11119 S ASHLAND AVE 321 W 111TH PL 850 W 122ND ST 342 W 110TH PL 12111 S GREEN ST 640 W 120TH ST 11928 S STEWART AVE 12020 S LOWE AVE 12014 S LOWE AVE 12014 S LOWE AVE 12038 S PERRY AVE 311 W 105TH PL 342 W 105TH ST 11340 S STEWART AVE 11405 S NORMAL AVE 1419 W 113TH PL 10757 S GLENROY AVE 227 W 109TH ST 10940 S BISHOP ST 328 W 110TH PL 253 W 110TH PL 253 W 110TH ST 1419 W 110TH ST 348 W 105TH ST 1419 W 110TH ST 348 W 110TH ST 349 W 115TH ST 349 W 115TH ST 349 W 105TH ST 349 W 105TH ST 349 W 115TH ST 349 W 115TH ST 349 W 105TH ST 349 W 115TH ST | Owned by City | POS-1 RS-3 RM-5 PMD 10 PMD 10 RS-3 RS-2 RS-3 RS-3 PMD 10 RT-4 RS-3 RS-3 RS-3 RS-3 RS-3 RS-3 RS-2 RS-2 RS-2 RS-2 RS-2 RS-2 RS-3 RS-3 RS-3 RS-3 RS-3 RS-3 RS-3 RS-3 | 33 AVONDALE 33 AVONDALE 33 ALBANY PARK 34 WEST PULLMAN 34 WEST PULLMAN 34 WEST PULLMAN 34 ROSELAND 34 WEST PULLMAN 34 ROSELAND 36 ROSELAND 37 ROSELAND 38 ROSELAND 39 ROSELAND 39 ROSELAND 30 ROSELAND 31 ROSELAND 31 ROSELAND 32 ROSELAND 33 ROSELAND 34 ROSELAND 34 ROSELAND 35 ROSELAND 36 ROSELAND 37 ROSELAND 38 ROSELAND 39 ROSELAND 30 ROSELAND 30 ROSELAND 31 ROSELAND 31 ROSELAND 32 ROSELAND 33 ROSELAND 34 ROSELAND 34 ROSELAND 35 ROSELAND 36 ROSELAND 36 ROSELAND 37 ROSELAND 38 ROSELAND | Unverified Unverified Unverified Unverified Verified Verified Verified Verified Verified Unverified | 11/30/1982 - 7/10/2002 - 6/2/2010 - 5/24/2013 - |
| 14-31-112-001-0000 13-24-402-002-0000 13-12-316-033-0000 25-29-203-002-0000 25-28-101-033-0000 25-28-101-033-0000 25-28-101-033-0000 25-28-101-033-0000 25-28-116-015-0000 25-28-116-015-0000 25-28-116-015-0000 25-28-104-007-0000 25-28-104-007-0000 25-28-102-038-0000 25-28-102-038-0000 25-28-102-038-0000 25-28-102-038-0000 25-28-101-030-0000 25-28-101-030-0000 25-28-101-030-0000 25-28-110-030-0000 25-28-110-030-0000 25-28-110-030-0000 25-28-110-030-0000 25-28-110-030-0000 25-16-215-017-0000 25-16-215-017-0000 25-11-302-0010000 25-11-302-0010000 25-11-302-010000 25-11-302-010000 25-11-302-010000 25-11-302-010000 25-11-302-010000 25-11-302-010000 25-11-302-010000 25-11-302-010000 25-11-302-010000 25-11-302-010000 25-11-302-010000 25-11-302-010000 25-11-302-010000 25-11-302-010000 25-11-302-010000 25-11-302-010000 25-11-302-010000 25-11-302-010000 25-11-302-010000 25-11-302-010000 25-11-302-010000 25-11-302-0100000 25-11-302-0100000 25-11-302-01000000 25-11-302-01000000000000000000000000000000 | 2346 W PALMER ST 2554 W BELMONT AVE 3012 N ALBANY AVE 4815 N SACRAMENTO AVE 915 W 120TH ST 12130 S GREEN ST 11934 S UNION AVE 334 W 104TH PL 147 W 118TH ST 12137 S HALSTED ST 11119 S ASHLAND AVE 321 W 111TH PL 850 W 122ND ST 342 W 110TH PL 12111 S GREEN ST 640 W 120TH ST 11928 S STEWART AVE 12020 S LOWE AVE 12014 S LOWE AVE 12014 S LOWE AVE 12014 S LOWE AVE 10538 S PERRY AVE 311 W 105TH PL 342 W 109TH ST 11340 S STEWART AVE 1419 W 113TH PL 10757 S GLENROY AVE 327 W 109TH ST 10917 S WENTWORTH AVE 29 W 112TH ST 10840 S BISHOP ST 328 W 110TH ST 1419 W 10TH ST 1419 S PARNELL AVE 11841 S GREEN ST | Owned by City | POS-1 RS-3 RM-5 PMD 10 PMD 10 RS-3 RS-2 RS-3 PMD 10 RS-3 PMD 10 RS-3 PMD 10 RS-3 RS-2 RS-3 RS-3 RS-2 RS-2 RS-2 RS-2 RS-2 RS-3 RS-3 RS-3 RS-3 RS-3 RS-3 RS-3 RS-3 | 33 AVONDALE 33 AVONDALE 33 AVONDALE 34 AVONDALE 34 AVONDALE 34 AVONDALE 34 WEST PULLMAN 34 ROSELAND 36 ROSELAND 37 ROSELAND 38 ROSELAND 39 ROSELAND 31 ROSELAND 31 ROSELAND 31 ROSELAND 32 ROSELAND 34 ROSELAND 36 ROSELAND 37 ROSELAND 38 ROSELAND 39 ROSELAND 30 ROSELAND 31 ROSELAND 31 ROSELAND 32 ROSELAND 33 ROSELAND 34 ROSELAND 34 ROSELAND 34 ROSELAND 36 ROSELAND 36 ROSELAND 37 ROSELAND 38 ROSELAND 38 ROSELAND 39 ROSELAND 30 ROSELAND 30 ROSELAND 31 ROSELAND 31 ROSELAND 32 ROSELAND 34 ROSELAND 35 ROSELAND 36 ROSELAND 36 ROSELAND 37 ROSELAND 38 ROSELAND 38 ROSELAND 38 ROSELAND 39 ROSELAND 30 ROSELAND 30 ROSELAND 30 ROSELAND 31 ROSELAND 32 ROSELAND 34 ROSELAND 35 ROSELAND 36 ROSELAND 37 ROSELAND 38 ROSELAND 38 ROSELAND 39 ROSELAND 30 ROSELAND 30 ROSELAND 30 ROSELAND 31 ROSELAND 31 ROSELAND 32 ROSELAND 34 ROSELAND 34 ROSELAND | Unverified Unverified Unverified Unverified Verified Verified Verified Verified Verified Verified Unverified Partially Verified Partially Verified Perified | 11/30/1982 - 7/10/2002 - 6/2/2010 - 5/24/2013 2/4/1998 - |
| 14-31-112-001-0000 13-24-402-002-0000 13-12-4102-002-0000 13-12-316-033-0000 25-29-203-002-0000 25-28-101-033-0000 25-28-101-033-0000 25-28-101-033-0000 25-28-116-015-0000 25-28-116-015-0000 25-28-116-015-0000 25-29-209-036-0000 25-28-102-030-0000 25-28-102-030-0000 25-28-102-030-0000 25-28-102-030-0000 25-28-102-030-0000 25-28-110-030-0000 25-28-110-030-0000 25-28-110-030-0000 25-28-110-030-0000 25-28-110-030-0000 25-16-214-041-0000 25-16-214-041-0000 25-16-214-041-0000 25-16-214-041-0000 25-16-214-041-0000 25-16-214-041-0000 25-16-214-041-0000 25-16-214-041-0000 25-16-415-012-0000 25-16-415-012-0000 25-16-415-012-0000 25-16-415-012-0000 25-16-415-012-0000 25-16-415-012-0000 25-16-415-012-0000 25-16-415-012-0000 25-16-415-012-0000 25-16-415-012-0000 25-16-415-012-0000 25-16-415-012-0000 25-16-415-012-0000 25-16-415-012-0000 25-16-415-012-0000 25-16-415-012-0000 25-16-415-012-0000 25-16-415-012-0000 25-16-415-012-0000 25-16-415-012-0000 25-16-415-012-0000 25-16-415-012-0000 25-16-415-012-0000 25-16-415-012-0000 25-16-415-012-0000 25-16-415-012-0000 25-16-415-012-0000 25-16-415-012-0000 25-16-415-012-0000 25-16-415-012-0000 25-16-415-012-0000 25-16-415-012-0000 25-16-415-012-0000 25-16-415-012-0000 25-16-415-012-0000 25-16-415-012-0000 25-16-415-012-0000 25-16-415-012-0000 25-16-415-012-0000 25-16-415-012-0000 25-16-415-012-0000 25-16-415-012-0000 25-16-415-012-0000 25-16-415-012-0000 25-16-415-012-0000 25-16-415-012-0000 25-16-415-012-0000 25-16-415-012-0000 25-16-415-012-0000 25-16-415-012-0000 25-16-415-012-0000 25-16-415-012-0000 25-16-415-012-0000 25-16-415-012-0000 25-16-415-012-0000 25-16-415-012-0000 25-16-415-012-0000 25-16-415-012-0000 25-16-415-012-0000 25-16-415-012-0000 25-16-415-012-0000 25-16-415-012-0000 25-16-415-012-0000 25-16-415-012-0000 25-16-415-012-0000 25-16-415-012-0000 | 2346 W PALMER ST 2554 W BELMONT AVE 3012 N ALBANY AVE 4815 N SACRAMENTO AVE 915 W 120TH ST 12130 5 GREEN ST 11934 S UNION AVE 334 W 104TH PL 147 W 118TH ST 12137 S HALSTED ST 11119 S ASHLAND AVE 321 W 111TH PL 850 W 122ND ST 342 W 110TH PL 12111 5 GREEN ST 640 W 120TH ST 11928 S STEWART AVE 12020 S LOWE AVE 12014 S LOWE AVE 12014 S LOWE AVE 12014 S LOWE AVE 10555 S PERRY AVE 311 W 105TH PL 342 W 109TH ST 11340 S STEWART AVE 1419 S STEWART AVE 1419 S S SEWART AVE 1419 S S S S S S S S S S S S S S S S S S S | Owned by City | POS-1 RS-3 RM-5 PMD 10 PMD 10 RS-3 RS-2 RS-3 PMD 10 RS-3 PMD 10 RT-4 RS-3 RS-3 RS-3 RS-2 RS-2 RS-2 RS-2 RS-2 RS-2 RS-2 RS-2 | 33 AVONDALE 33 AVONDALE 33 AVONDALE 34 AVONDALE 34 AVONDALE 34 AVONDALE 34 WEST PULLMAN 34 ROSELAND 36 ROSELAND 37 ROSELAND 38 ROSELAND 39 ROSELAND 30 ROSELAND 31 ROSELAND 31 ROSELAND 32 ROSELAND 33 ROSELAND 34 ROSELAND 35 ROSELAND 36 ROSELAND 37 ROSELAND 38 ROSELAND 39 ROSELAND 30 ROSELAND 31 ROSELAND 31 ROSELAND 32 ROSELAND 33 ROSELAND 34 ROSELAND 34 ROSELAND 35 ROSELAND 36 ROSELAND 37 ROSELAND 38 ROSELAND 39 ROSELAND 30 ROSELAND 31 ROSELAND 31 ROSELAND 32 ROSELAND 33 ROSELAND 34 ROSELAND 34 ROSELAND 34 ROSELAND 36 ROSELAND 37 ROSELAND 38 ROSELAND 39 ROSELAND 30 ROSELAND 31 ROSELAND 31 ROSELAND 32 ROSELAND 33 ROSELAND 34 ROSELAND 34 ROSELAND 34 ROSELAND 35 ROSELAND 36 ROSELAND 37 ROSELAND 38 ROSELAND 39 ROSELAND 30 ROSELAND 30 ROSELAND 31 ROSELAND 32 ROSELAND 34 ROSELAND 35 ROSELAND 36 ROSELAND 36 ROSELAND 37 ROSELAND 38 ROSELAND 39 ROSELAND 30 ROSELAND 30 ROSELAND 31 ROSELAND 31 ROSELAND 32 ROSELAND 33 ROSELAND 34 ROSELAND | Unverified Unverified Unverified Unverified Verified Verified Verified Verified Verified Unverified Partially Verified Verifie | 11/30/1982 - 7/10/2002 - 6/2/2010 - 5/24/2013 |
| 14-31-112-001-0000 13-24-402-002-0000 13-12-316-033-0000 25-29-203-002-0000 25-29-209-047-0000 25-28-101-033-0000 25-16-206-036-0000 25-28-116-015-0000 25-28-116-015-0000 25-28-116-015-0000 25-29-209-036-0000 25-21-204-007-0000 25-29-209-036-00000 25-28-102-038-00000 25-28-102-038-00000 25-28-102-038-00000 25-28-102-038-00000 25-28-110-030-00000 25-28-110-030-00000 25-28-110-030-00000 25-28-110-030-00000 25-28-110-030-00000 25-11-310-0000000000000000000000000000000 | 2346 W PALMER ST 2554 W BELMONT AVE 3012 N ALBANY AVE 4815 N SACRAMENTO AVE 915 W 120TH ST 12130 S GREEN ST 11934 S UNION AVE 334 W 104TH PL 147 W 118TH ST 12137 S HALSTED ST 11119 S ASHLAND AVE 321 W 111TH PL 850 W 122ND ST 342 W 10TH PL 12111 S GREEN ST 640 W 120TH ST 11928 S STEWART AVE 12020 S LOWE AVE 12014 S LOWE AVE 12014 S LOWE AVE 10538 S PERRY AVE 311 W 106TH PL 342 W 109TH ST 11340 S STEWART AVE 11405 S NORMAL AVE 1419 W 113TH PL 10757 S GLENROY AVE 327 W 109TH ST 10940 S BISHOP ST 328 W 110TH PL 253 W 110TH PL 253 W 110TH ST 1419 W 113TH PL 253 W 110TH ST 1419 W 113TH PL 253 W 110TH ST 1419 W 110TH ST | Owned by City | POS-1 RS-3 RM-5 PMD 10 PMD 10 RS-3 RS-2 RS-3 RS-3 PMD 10 RT-4 RS-3 RS-3 RS-3 RS-3 RS-3 RS-3 RS-3 RS-3 | 33 AVONDALE 33 AVONDALE 33 ALBANY PARK 34 WEST PULLMAN 34 WEST PULLMAN 34 WEST PULLMAN 34 ROSELAND 34 WEST PULLMAN 34 ROSELAND 35 WEST PULLMAN 36 ROSELAND 37 WEST PULLMAN 37 ROSELAND 38 WEST PULLMAN 39 WEST PULLMAN 30 WEST PULLMAN 30 WEST PULLMAN 30 WEST PULLMAN 31 WEST PULLMAN 32 WEST PULLMAN 33 WEST PULLMAN 34 WEST PULLMAN 34 ROSELAND 36 ROSELAND 37 ROSELAND 38 ROSELAND 39 ROSELAND 30 ROSELAND 31 ROSELAND 31 ROSELAND 32 ROSELAND 33 ROSELAND 34 ROSELAND 34 ROSELAND 35 ROSELAND 36 ROSELAND 37 ROSELAND 38 ROSELAND 39 ROSELAND 30 ROSELAND 31 ROSELAND 31 ROSELAND 32 ROSELAND 33 ROSELAND 34 ROSELAND 35 ROSELAND 36 ROSELAND 37 ROSELAND 38 ROSELAND 39 ROSELAND 30 ROSELAND 31 ROSELAND 31 ROSELAND 32 ROSELAND 33 ROSELAND 34 ROSELAND 35 ROSELAND 36 ROSELAND 37 ROSELAND 38 ROSELAND 39 ROSELAND 30 ROSELAND 30 ROSELAND 31 ROSELAND 31 ROSELAND 32 ROSELAND 33 ROSELAND 34 ROSELAND 35 ROSELAND 36 ROSELAND 37 ROSELAND 38 ROSELAND 39 ROSELAND 30 ROSELAND 30 ROSELAND 31 ROSELAND 31 ROSELAND 32 ROSELAND 33 ROSELAND 34 ROSELAND 35 ROSELAND 36 ROSELAND 37 ROSELAND 38 ROSELAND 38 ROSELAND 39 ROSELAND 30 ROSELAND 30 ROSELAND 31 ROSELAND 31 ROSELAND 32 ROSELAND 33 ROSELAND 34 ROSELAND 35 ROSELAND 36 ROSELAND 36 ROSELAND 37 ROSELAND 38 ROSELAND | Unverified - Unverified - Unverified - Unverified - Unverified - Verified - Partially Verified - Verified - Verified - Verified - Verified - Unverified - Unverif | 11/30/1982 - 7/10/2002 - 6/2/2010 - 5/24/2013 |
| 14-31-112-001-0000 13-24-402-002-0000 13-12-316-033-0000 25-29-203-002-0000 25-28-101-033-0000 25-28-101-033-0000 25-28-101-033-0000 25-28-101-033-0000 25-28-116-015-0000 25-28-116-015-0000 25-28-116-015-0000 25-28-116-015-0000 25-28-102-0000 25-28-102-0000 25-28-102-0000 25-28-102-0000 25-28-102-0000 25-28-102-00000 25-28-102-0000 25-28-102-0000 25-28-102-0000 25-28-102-0000 25-28-102-0000 25-28-102-0000 25-28-102-0000 25-16-215-017-0000 25-16-215-017-0000 25-16-215-017-0000 25-16-215-017-0000 25-11-302-00000 25-20-112-00000 25-11-302-000000 25-11-302-0000000 25-11-302-00100000000000000000000000000000 | 2346 W PALMER ST 2554 W BELMONT AVE 3012 N ALBANY AVE 4815 N SACRAMENTO AVE 915 W 120TH ST 12130 S GREEN ST 11934 S UNION AVE 334 W 104TH PL 147 W 118TH ST 12137 S HALSTED ST 11119 S ASHLAND AVE 321 W 111TH PL 850 W 122ND ST 342 W 110TH PL 12111 S GREEN ST 640 W 120TH ST 11928 S STEWART AVE 12020 S LOWE AVE 12014 S LOWE AVE 12014 S LOWE AVE 12014 S LOWE AVE 10538 S PERRY AVE 311 W 105TH PL 342 W 109TH ST 11340 S STEWART AVE 149 W 113TH PL 10757 S GLENROY AVE 327 W 109TH ST 10917 S WENTWORTH AVE 29 W 112TH ST 10917 S WENTWORTH AVE 29 W 112TH ST 1040 S BISHOP ST 328 W 110TH PL 253 W 110TH ST 1419 W 110TH ST 348 W 105TH ST 149 W 110TH ST 1419 S PARNELL AVE 11841 S GREEN ST 126 W 111TH ST 1255 W 119TH ST 12138 S UNION AVE | Owned by City - | POS-1 RS-3 RM-5 PMD 10 PMD 10 RS-3 RS-2 RS-3 PMD 10 RS-3 PMD 10 RS-3 PMD 10 RS-3 RS-3 RS-3 RS-3 RS-3 RS-2 RS-2 RS-2 RS-2 RS-2 RS-2 RS-2 RS-2 | 33 AVONDALE 33 AVONDALE 33 AVONDALE 34 AVONDALE 34 AVONDALE 34 AVONDALE 34 WEST PULLMAN 36 WEST PULLMAN 37 WEST PULLMAN 38 WEST PULLMAN 39 WEST PULLMAN 30 WEST PULLMAN 30 WEST PULLMAN 31 WEST PULLMAN 32 WEST PULLMAN 34 WEST PULLMAN 35 ROSELAND 36 ROSELAND 37 ROSELAND 37 ROSELAND 38 ROSELAND 39 ROSELAND 30 MORGAN PARK 30 MORGAN PARK 31 MORGAN PARK 32 MORGAN PARK 34 ROSELAND 35 ROSELAND 36 ROSELAND 37 ROSELAND 38 ROSELAND 39 ROSELAND 31 ROSELAND 31 ROSELAND 31 ROSELAND 32 ROSELAND 34 ROSELAND 34 ROSELAND 35 ROSELAND 36 ROSELAND 37 ROSELAND 38 ROSELAND 39 ROSELAND 31 ROSELAND 31 ROSELAND 32 ROSELAND 33 ROSELAND 34 ROSELAND 34 ROSELAND 35 ROSELAND 36 ROSELAND 37 ROSELAND 38 ROSELAND 38 ROSELAND 39 ROSELAND 31 ROSELAND 31 ROSELAND 31 ROSELAND 32 ROSELAND 33 ROSELAND 34 ROSELAND 34 ROSELAND 35 ROSELAND 36 ROSELAND 37 ROSELAND 38 ROSELAND 38 ROSELAND 39 ROSELAND 30 ROSELAND 31 ROSELAND 31 ROSELAND 32 ROSELAND 33 ROSELAND 34 ROSELAND 35 ROSELAND 36 ROSELAND 37 ROSELAND 38 ROSELAND 38 ROSELAND 39 ROSELAND 30 ROSELAND 30 ROSELAND 31 ROSELAND 32 ROSELAND 34 ROSELAND 34 ROSELAND 35 ROSELAND 36 ROSELAND 37 ROSELAND 38 ROSELAND 38 ROSELAND 39 ROSELAND 30 ROSELAND 30 ROSELAND 30 ROSELAND 31 ROSELAND 32 ROSELAND 34 ROSELAND 34 ROSELAND 35 ROSELAND 36 ROSELAND 37 ROSELAND 38 ROSELAND 38 ROSELAND 39 ROSELAND 30 ROSELAND 30 ROSELAND 30 ROSELAND 30 ROSELAND 31 ROSELAND 31 ROSELAND 32 ROSELAND 34 ROSELAND 34 ROSELAND 35 ROSELAND 36 ROSELAND 37 ROSELAND 38 ROSELAND 38 ROSELAND 39 ROSELAND 30 ROSELAND 30 ROSELAND 30 ROSELAND 31 ROSELAND 31 ROSELAND 31 ROSELAND 32 ROSELAND 34 ROSELAND | Unverified Unverified Unverified Unverified Verified Verified Verified Verified Unverified Verified Verifi | 11/30/1982 - 7/10/2002 - 6/2/2010 - 5/24/2013 |
| 14-31-112-001-0000 13-24-402-002-0000 13-12-4102-002-0000 13-12-316-033-0000 25-29-203-002-0000 25-28-101-033-0000 25-18-101-33-0000 25-18-101-33-0000 25-18-101-0000 25-28-116-015-0000 25-28-116-015-0000 25-29-209-036-0000 25-28-102-030-0000 25-28-102-030-0000 25-28-102-030-0000 25-28-102-030-0000 25-28-102-030-0000 25-28-102-030-0000 25-28-110-030-0000 25-28-110-030-0000 25-28-110-030-0000 25-16-214-041-0000 25-16-214-041-0000 25-16-214-041-0000 25-16-214-041-0000 25-16-214-041-0000 25-16-214-041-0000 25-16-214-041-0000 25-16-214-041-0000 25-16-214-041-0000 25-16-217-302-009-0000 25-16-415-012-0000 25-16-415-012-0000 25-16-415-012-0000 25-16-415-012-0000 25-16-415-012-0000 25-16-415-012-0000 25-16-415-012-0000 25-16-415-012-0000 25-16-415-012-0000 25-16-415-012-0000 25-16-415-012-0000 25-16-415-012-0000 25-16-415-012-0000 25-16-428-012-0000 25-16-428-012-0000 25-16-428-012-0000 25-16-428-012-0000 25-16-428-012-0000 25-16-428-012-0000 25-28-117-012-0000 25-28-117-012-0000 25-28-117-012-0000 | 2346 W PALMER ST 2554 W BELMONT AVE 3012 N ALBANY AVE 4815 N SACRAMENTO AVE 915 W 120TH ST 12130 5 GREEN ST 11934 S UNION AVE 334 W 104TH PL 147 W 118TH ST 12137 S HALSTED ST 11119 S ASHLAND AVE 321 W 111TH PL 850 W 122ND ST 342 W 110TH PL 12111 5 GREEN ST 640 W 120TH ST 11928 S STEWART AVE 12020 S LOWE AVE 12014 S LOWE AVE 12014 S LOWE AVE 12014 S LOWE AVE 1311 W 106TH PL 342 W 109TH ST 11340 S STEWART AVE 1419 S STEWART AVE 1 | Owned by City | POS-1 RS-3 RM-5 PMD 10 PMD 10 RS-3 RS-2 RS-3 PMD 10 RT-4 RS-3 PMD 10 RT-4 RS-3 RS-3 RS-3 RS-3 RS-2 RS-2 RS-2 RS-2 RS-2 RS-2 RS-2 RS-2 | 33 AVONDALE 33 AVONDALE 33 AVONDALE 34 AVONDALE 34 AVONDALE 35 ALBANY PARK 34 WEST PULLMAN 34 ROSELAND 36 ROSELAND 37 ROSELAND 38 ROSELAND 39 ROSELAND 30 ROSELAND 31 ROSELAND 32 ROSELAND 34 ROSELAND 35 ROSELAND 36 ROSELAND 37 ROSELAND 38 ROSELAND 39 ROSELAND 30 ROSELAND 31 ROSELAND 32 ROSELAND 34 ROSELAND 35 ROSELAND 36 ROSELAND 37 ROSELAND 38 ROSELAND 39 ROSELAND 30 ROSELAND 31 ROSELAND 32 ROSELAND 33 ROSELAND 34 ROSELAND 35 ROSELAND 36 ROSELAND 37 ROSELAND 38 ROSELAND 39 ROSELAND 30 ROSELAND 31 ROSELAND 31 ROSELAND 32 ROSELAND 33 ROSELAND 34 ROSELAND 34 ROSELAND 35 ROSELAND 36 ROSELAND 37 ROSELAND 38 ROSELAND 39 ROSELAND 30 ROSELAND 30 ROSELAND 31 ROSELAND 32 ROSELAND 33 ROSELAND 34 ROSELAND 34 ROSELAND 35 ROSELAND 36 ROSELAND 37 ROSELAND 38 ROSELAND 39 ROSELAND 30 ROSELAND 30 ROSELAND 31 ROSELAND 32 ROSELAND 33 ROSELAND 34 ROSELAND 35 ROSELAND 36 ROSELAND 37 ROSELAND 38 ROSELAND 39 ROSELAND 30 ROSELAND 30 ROSELAND 31 ROSELAND 32 ROSELAND 33 ROSELAND 34 ROSELAND 35 ROSELAND 36 ROSELAND 37 ROSELAND 38 ROSELAND 39 ROSELAND 30 ROSELAND 30 ROSELAND 30 ROSELAND 31 ROSELAND 32 ROSELAND 33 ROSELAND 34 ROSELAND 35 ROSELAND 36 ROSELAND 37 ROSELAND 38 ROSELAND 39 ROSELAND 30 ROSELAND 30 ROSELAND 30 ROSELAND 31 ROSELAND 32 ROSELAND 33 ROSELAND 34 ROSELAND 34 ROSELAND 35 ROSELAND 36 ROSELAND 36 ROSELAND 37 ROSELAND 38 ROSELAND 38 ROSELAND 39 ROSELAND 30 ROSELAND 30 ROSELAND 30 ROSELAND 31 ROSELAND 31 ROSELAND 32 ROSELAND 34 ROSELAND 36 ROSELAND 37 ROSELAND 38 ROSELAND 38 ROSELAND 39 ROSELAND 30 ROSELAND | Unverified Unverified Unverified Verified Verified Verified Verified Verified Unverified Verified Verified Verified Verified Verified Verified Unverified Unverified Unverified Unverified Verified Verified Unverified Unverified Verified Verified Unverified Unverified Unverified Unverified Verified Verified Unverified U | 11/30/1982 - 7/10/2002 - 6/2/2010 - 5/24/2013 |
| 14-31-112-001-0000 13-24-402-002-0000 13-12-316-033-0000 25-29-203-002-0000 25-29-209-047-0000 25-28-101-033-0000 25-16-206-036-0000 25-28-116-015-0000 25-28-116-015-0000 25-28-116-015-0000 25-29-209-036-0000 25-29-209-036-0000 25-28-102-038-0000 25-28-102-038-0000 25-28-102-038-0000 25-28-102-038-0000 25-28-110-043-0000 25-28-110-043-0000 25-28-110-043-0000 25-16-131-010-0000 25-16-131-010-0000 25-16-131-010-0000 25-16-131-010-0000 25-16-131-010-0000 25-16-131-010-0000 25-16-131-010-0000 25-16-131-010-0000 25-16-131-010-0000 25-16-131-010-0000 25-16-131-010-0000 25-16-131-010-0000 25-16-131-010-0000 25-16-131-010-0000 25-16-131-010-0000 25-16-131-010-0000 25-16-131-010-0000 25-16-131-010-0000 25-16-131-010-0000 25-16-131-010-0000 25-16-131-010-0000 25-16-131-010-0000 25-16-131-010-0000 25-16-131-010-0000 25-16-131-010-0000 25-16-131-010-0000 25-16-131-00000 25-16-131-00000 25-16-131-00000 25-16-131-00000 25-16-131-000000 25-16-131-000000 25-16-131-000000 25-16-131-0000000 25-16-131-00000000000000000000000000000000 | 2346 W PALMER ST 2554 W BELMONT AVE 3012 N ALBANY AVE 4815 N SACRAMENTO AVE 915 W 120TH ST 12130 S GREEN ST 11934 S UNION AVE 334 W 104TH PL 147 W 118TH ST 12137 S HALSTED ST 11119 S ASHLAND AVE 321 W 111TH PL 850 W 122ND ST 342 W 10TH PL 12111 S GREEN ST 640 W 120TH ST 11928 S STEWART AVE 12020 S LOWE AVE 12014 S LOWE AVE 12014 S LOWE AVE 10538 S PERRY AVE 311 W 106TH PL 342 W 109TH ST 11340 S STEWART AVE 11405 S NORMAL AVE 1419 W 113TH PL 10757 S GLENROY AVE 327 W 109TH ST 10940 S BISHOP ST 328 W 110TH PL 253 W 110TH PL 253 W 110TH ST 1419 W 113TH PL 253 W 110TH ST 1419 W 113TH PL 253 W 110TH ST 1419 W 113TH ST 10940 S BISHOP ST 328 W 110TH PL 253 W 110TH ST 1419 W 113TH ST 10940 S BISHOP ST 328 W 110TH PL 253 W 110TH ST 1419 W 110TH ST 1419 W 110TH ST 1310 S SPRANELL AVE 11841 S GREEN ST 226 W 111TH ST 12138 S UNION AVE 638 W 120TH ST | Owned by City | POS-1 RS-3 RM-5 PMD 10 PMD 10 RS-3 RS-2 RS-3 RS-3 PMD 10 RT-4 RS-3 RS-3 RS-3 RS-3 RS-3 RS-3 RS-3 RS-3 | 33 AVONDALE 33 AVONDALE 33 ALBANY PARK 34 WEST PULLMAN 34 WEST PULLMAN 34 WEST PULLMAN 34 ROSELAND 34 WEST PULLMAN 34 ROSELAND 35 WEST PULLMAN 36 ROSELAND 37 WEST PULLMAN 37 ROSELAND 38 WEST PULLMAN 39 WEST PULLMAN 30 WEST PULLMAN 30 WEST PULLMAN 31 WEST PULLMAN 32 WEST PULLMAN 33 WEST PULLMAN 34 WEST PULLMAN 34 ROSELAND 36 ROSELAND 37 ROSELAND 38 ROSELAND 39 ROSELAND 30 ROSELAND 31 ROSELAND 31 ROSELAND 32 ROSELAND 33 ROSELAND 34 ROSELAND 34 ROSELAND 35 ROSELAND 36 ROSELAND 37 ROSELAND 38 ROSELAND 39 ROSELAND 30 ROSELAND 31 ROSELAND 31 ROSELAND 32 ROSELAND 33 ROSELAND 34 ROSELAND 35 ROSELAND 36 ROSELAND 37 ROSELAND 38 ROSELAND 39 ROSELAND 39 ROSELAND 30 ROSELAND 30 ROSELAND 31 ROSELAND 31 ROSELAND 32 ROSELAND 33 ROSELAND 34 ROSELAND 34 ROSELAND 35 ROSELAND 36 ROSELAND 37 ROSELAND 38 ROSELAND 39 ROSELAND 30 ROSELAND 30 ROSELAND 31 ROSELAND 32 ROSELAND 33 ROSELAND 34 ROSELAND 35 ROSELAND 36 ROSELAND 37 ROSELAND 38 ROSELAND 39 ROSELAND 30 ROSELAND 30 ROSELAND 31 ROSELAND 32 ROSELAND 33 ROSELAND 34 ROSELAND 35 ROSELAND 36 ROSELAND 37 ROSELAND 38 ROSELAND 39 ROSELAND 30 ROSELAND 30 ROSELAND 31 ROSELAND 32 ROSELAND 33 ROSELAND 34 ROSELAND 35 ROSELAND 36 ROSELAND 37 ROSELAND 38 ROSELAND 39 ROSELAND 30 ROSELAND 30 ROSELAND 30 ROSELAND 31 ROSELAND 31 ROSELAND 32 ROSELAND 33 ROSELAND 34 ROSELAND 35 ROSELAND 36 ROSELAND 37 ROSELAND 38 ROSELAND 38 ROSELAND 39 ROSELAND 30 ROSELAND 31 ROSELAND 31 ROSELAND 32 ROSELAND 34 ROSELAND 34 ROSELAND 35 ROSELAND 36 ROSELAND 37 ROSELAND 37 ROSELAND 38 ROSELAND 39 ROSELAND 30 ROSELAND 30 ROSELAND 30 ROSELAND 31 ROSELAND 31 ROSELAND 31 ROSELAND 32 ROSELAND 34 ROSELAND 36 ROSELAND 37 ROSELAND 38 ROSELAND 39 ROSELAND 30 ROSELAND 30 ROSELAND 30 ROSELAND 31 ROSELAND 34 ROSELAND 34 ROSELAND 34 ROSELAND 36 ROSELAND 37 ROSELAND 38 ROSELAND 38 ROSELAND 39 ROSELAND 30 ROSELAND 30 ROSELAND 30 ROSELAND 31 ROSE | Unverified Unverified Unverified Verified Verified Verified Unverified Verified Verified Verified Unverified Verified Verified Verified Verified Verified Verified Verified Unverified Unverified Unverified Verified Verified Verified Unverified Unverified Unverified Unverified Verified Verified Unverified Unv | 11/30/1982 - 7/10/2002 - 6/2/2010 - 5/24/2013 |
| 14-31-112-001-0000 13-24-402-002-0000 13-12-316-033-0000 25-29-203-002-0000 25-28-101-033-0000 25-28-101-033-0000 25-28-101-033-0000 25-28-101-033-0000 25-28-101-033-0000 25-28-116-015-0000 25-28-116-015-0000 25-28-116-015-0000 25-28-116-015-0000 25-28-101-030-0000 25-28-101-030-0000 25-28-101-030-0000 25-28-101-030-0000 25-28-101-030-0000 25-28-101-030-0000 25-28-101-030-0000 25-28-101-030-0000 25-28-101-030-0000 25-28-101-030-0000 25-28-101-030-0000 25-28-101-030-0000 25-28-11-030-0000 25-28-11-030-00000 25-28-11-030-00000 25-28-11-030-00000 25-28-11-030-00000 25-28-11-030-00000 25-28-11-030-00000 25-28-11-030-00000 25-28-11-030-0000000000000000000000000000000 | 2346 W PALMER ST 2554 W BELMONT AVE 3012 N ALBANY AVE 4815 N SACRAMENTO AVE 915 W 120TH ST 12130 S GREEN ST 11934 S UNION AVE 334 W 104TH PL 147 W 118TH ST 12137 S HALSTED ST 11119 S ASHLAND AVE 321 W 111TH PL 850 W 122ND ST 342 W 110TH PL 12111 S GREEN ST 640 W 120TH ST 11928 S STEWART AVE 12020 S LOWE AVE 12014 S LOWE AVE 12014 S LOWE AVE 12014 S LOWE AVE 10538 S PERRY AVE 311 W 105TH PL 342 W 109TH ST 11340 S STEWART AVE 1419 W 113TH PL 10757 S GLENROY AVE 327 W 109TH ST 10917 S WENTWORTH AVE 29 W 112TH ST 10917 S WENTWORTH AVE 29 W 112TH ST 10410 S BISHOP ST 328 W 110TH PL 253 W 110TH ST 1419 W 110TH ST 348 W 105TH ST 1419 W 110TH ST 1419 S SINION AVE 638 W 120TH ST 12138 S UNION AVE 638 W 120TH ST 11939 S UNION AVE | Owned by City - | POS-1 RS-3 RM-5 PMD 10 PMD 10 RS-3 RS-2 RS-3 RS-3 PMD 10 RS-3 PMD 10 RS-3 RS-3 RS-3 RS-3 RS-3 RS-2 RS-2 RS-2 RS-2 RS-2 RS-2 RS-2 RS-2 | 33 AVONDALE 33 AVONDALE 33 AVONDALE 33 ALBANY PARK 34 WEST PULLMAN 36 WEST PULLMAN 37 WEST PULLMAN 38 WEST PULLMAN 39 WEST PULLMAN 30 WEST PULLMAN 30 WEST PULLMAN 31 WEST PULLMAN 32 WEST PULLMAN 33 WEST PULLMAN 34 WEST PULLMAN 34 ROSELAND 34 ROSELAND 34 ROSELAND 35 ROSELAND 36 MORGAN PARK 37 MORGAN PARK 38 MORGAN PARK 39 MORGAN PARK 30 ROSELAND 31 ROSELAND 34 ROSELAND 34 ROSELAND 35 ROSELAND 36 ROSELAND 37 ROSELAND 38 ROSELAND 39 ROSELAND 30 ROSELAND 30 ROSELAND 31 ROSELAND 32 ROSELAND 34 ROSELAND 34 ROSELAND 35 ROSELAND 36 ROSELAND 37 ROSELAND 38 ROSELAND 39 ROSELAND 30 ROSELAND 31 ROSELAND 31 ROSELAND 32 ROSELAND 33 ROSELAND 34 ROSELAND 34 ROSELAND 35 ROSELAND 36 ROSELAND 37 ROSELAND 38 ROSELAND 39 ROSELAND 31 ROSELAND 31 ROSELAND 32 ROSELAND 33 ROSELAND 34 ROSELAND 35 ROSELAND 36 ROSELAND 37 ROSELAND 38 ROSELAND 39 ROSELAND 39 ROSELAND 30 ROSELAND 30 ROSELAND 31 ROSELAND 32 ROSELAND 33 ROSELAND 34 ROSELAND 35 ROSELAND 36 ROSELAND 37 ROSELAND 38 ROSELAND 39 ROSELAND 30 ROSELAND 30 ROSELAND 31 ROSELAND 32 ROSELAND 33 ROSELAND 34 ROSELAND 35 ROSELAND 36 ROSELAND 37 ROSELAND 38 ROSELAND 39 ROSELAND 30 ROSELAND 30 ROSELAND 31 ROSELAND 32 ROSELAND 33 ROSELAND 34 ROSELAND 35 ROSELAND 36 ROSELAND 37 ROSELAND 37 ROSELAND 38 ROSELAND 39 ROSELAND 30 ROSELAND 30 ROSELAND 30 ROSELAND 31 ROSELAND 32 ROSELAND 34 ROSELAND 35 ROSELAND 36 ROSELAND 37 ROSELAND 38 ROSELAND 39 ROSELAND 30 ROSELAND 30 ROSELAND 30 ROSELAND 31 ROSELAND 32 ROSELAND 34 ROSELAND 34 ROSELAND 35 ROSELAND 36 ROSELAND 37 ROSELAND 38 ROSELAND 38 ROSELAND 39 ROSELAND 30 ROSELAND 30 ROSELAND 30 ROSELAND 31 ROSELAND 31 ROSELAND 31 ROSELAND 32 ROSELAND 34 ROSELAND 36 ROSELAND 37 ROSELAND 38 ROSELAND 38 ROSELAND 39 ROSELAND 30 ROSELAND 30 ROSE | Unverified Unverified Unverified Verified Verified Verified Verified Verified Verified Verified Unverified Unv | 11/30/1982 - 7/10/2002 - 6/2/2010 - 5/24/2013 |
| 14-31-112-001-0000 13-24-402-002-0000 13-12-316-033-0000 25-29-203-002-0000 25-28-101-033-0000 25-28-101-033-0000 25-28-101-035-0000 25-28-101-035-0000 25-28-101-035-0000 25-28-101-035-0000 25-28-101-035-0000 25-28-101-035-0000 25-28-101-035-0000 25-28-101-035-0000 25-28-101-035-0000 25-28-101-035-0000 25-28-101-035-0000 25-28-101-035-0000 25-28-101-035-0000 25-28-101-035-0000 25-101-035-0000 25-101-035-0000 25-101-035-0000 25-101-035-0000 25-101-035-0000 25-101-035-0000 25-101-035-0000 25-101-035-0000 25-101-035-0000 25-101-035-0000 25-101-035-0000 25-101-035-0000 25-101-035-0000 25-101-035-0000 25-101-035-0000 25-101-035-0000 25-101-035-0000 25-101-035-0000 25-101-035-0000 25-101-035-0000 25-101-035-0000 25-101-035-00000 25-101-035-00000 25-101-035-000000 25-101-035-00000 25-101-035-000000 25-101-035-000000000000000000000000000000 | 2346 W PALMER ST 2554 W BELMONT AVE 3012 N ALBANY AVE 4815 N SACRAMENTO AVE 915 W 120TH ST 12130 S GREEN ST 11934 S UNION AVE 334 W 104TH PL 147 W 118TH ST 12137 S HALSTED ST 11119 S ASHLAND AVE 321 W 111TH PL 850 W 122ND ST 342 W 110TH PL 12111 S GREEN ST 640 W 120TH ST 11928 S STEWART AVE 12020 S LOWE AVE 12014 S LOWE AVE 12014 S LOWE AVE 12014 S LOWE AVE 12014 S LOWE AVE 11313 W 106TH PL 312 W 109TH ST 11340 S STEWART AVE 1419 W 113TH PL 10757 S GLENROY AVE 327 W 109TH ST 10917 S WENTWORTH AVE 29 W 112TH ST 10940 S BISHOP ST 328 W 110TH PL 253 W 110TH PL 253 W 110TH ST 330 W 105TH ST 1419 W 110TH ST 330 W 105TH ST 11950 S PARNELL AVE 11841 S GREEN ST 226 W 111TH ST 355 W 119TH ST 12138 S UNION AVE 638 W 120TH ST | Owned by City | POS-1 RS-3 RM-5 PMD 10 PMD 10 RS-3 RS-2 RS-3 PMD 10 RT-4 RS-3 PMD 10 RT-4 RS-3 RS-3 RS-3 RS-3 RS-2 RS-2 RS-2 RS-2 RS-2 RS-2 RS-2 RS-2 | 33 AVONDALE 33 AVONDALE 33 ALBANY PARK 34 WEST PULLMAN 36 WEST PULLMAN 37 WEST PULLMAN 38 WEST PULLMAN 39 WEST PULLMAN 30 WEST PULLMAN 30 WEST PULLMAN 31 WEST PULLMAN 32 WEST PULLMAN 34 ROSELAND 34 ROSELAND 35 ROSELAND 36 ROSELAND 37 ROSELAND 38 ROSELAND 39 ROSELAND 30 WEST PULLMAN 30 WEST PULLMAN 31 WEST PULLMAN 32 WEST PULLMAN 34 WORGAN PARK 35 ROSELAND 36 ROSELAND 37 ROSELAND 38 WEST PULLMAN 39 WEST PULLMAN 30 WEST PULLMAN 31 WEST PULLMAN 32 WEST PULLMAN 33 WEST PULLMAN 34 WEST PULLMAN | Unverified Unverified Unverified Verified Verified Verified Verified Unverified Unverified Verified Verified Unverified U | 11/30/1982 - 7/10/2002 - 6/2/2010 - 5/24/2013 |
| 14-31-112-001-0000 13-24-402-002-0000 13-12-316-033-0000 25-29-209-047-0000 25-28-101-033-0000 25-28-209-047-0000 25-28-101-033-0000 25-16-206-036-0000 25-28-116-015-0000 25-28-116-015-0000 25-29-209-036-0000 25-29-209-036-0000 25-29-209-036-0000 25-28-102-038-0000 25-28-102-038-0000 25-28-102-038-0000 25-28-102-038-0000 25-28-110-030-0000 25-28-110-030-0000 25-28-110-030-0000 25-28-110-030-0000 25-28-110-030-0000 25-16-215-017-0000 25-16-215-017-0000 25-16-215-017-0000 25-16-215-017-0000 25-16-215-019-0000 25-16-215-019-0000 25-16-415-012-0000 25-16-415-012-0000 25-16-415-012-0000 25-16-415-012-0000 25-16-415-012-0000 25-16-415-012-0000 25-16-415-012-0000 25-16-415-012-0000 25-16-415-012-0000 25-16-415-012-0000 25-16-428-031-0000 25-16-26-099-0000 25-16-28-104-039-0000 25-28-110-410-0000 25-28-110-410-0000 25-28-110-410-0000 25-28-110-410-0000 25-28-110-410-0000 25-28-110-410-0000 25-28-110-410-0000 25-28-110-410-0000 25-28-110-410-0000 25-28-110-410-0000 25-28-110-410-0000 25-28-110-410-0000 25-28-110-410-0000 25-28-110-410-0000 25-28-110-410-0000 25-28-110-410-0000 25-28-110-410-0000 25-28-110-410-0000 25-28-110-410-0000 25-28-110-410-0000 25-28-110-410-0000 25-28-110-410-0000 25-28-110-410-0000 25-28-110-410-0000 25-28-110-410-0000 25-28-110-410-0000 25-28-110-410-0000 25-28-110-410-0000 25-28-110-410-0000 25-28-110-410-0000 25-28-110-410-0000 25-28-110-410-0000 25-28-110-410-0000 25-28-110-410-0000 25-28-110-410-0000 25-28-110-410-0000 25-28-110-410-0000 25-28-110-410-0000 25-28-110-410-0000 25-28-110-410-0000 25-28-110-410-0000 25-28-110-410-0000 25-28-110-410-0000 25-28-110-410-0000 25-28-110-410-0000 25-28-110-410-0000 25-28-110-410-0000 25-28-110-410-0000 25-28-110-410-0000 25-28-110-410-0000 25-28-110-410-0000 25-28-110-410-0000 | 2346 W PALMER ST 2554 W BELMONT AVE 3012 N ALBANY AVE 4815 N SACRAMENTO AVE 915 W 120TH ST 12130 S GREEN ST 11934 S UNION AVE 334 W 104TH PL 147 W 118TH ST 12137 S HALSTED ST 11119 S ASHLAND AVE 321 W 111TH PL 850 W 122ND ST 342 W 107TH PL 12111 S GREEN ST 640 W 120TH ST 11928 S STEWART AVE 12020 S LOWE AVE 12014 S LOWE AVE 12014 S LOWE AVE 12015 S STEWART AVE 1419 W 105TH PL 144 W 109TH ST 11340 S STEWART AVE 1419 W 113TH PL 10757 S GLENROY AVE 327 W 109TH ST 10917 S WENTWORTH AVE 29 W 112TH ST 10940 S BISHOP ST 328 W 110TH PL 253 W 110TH ST 1419 W 113TH ST 1419 W 113TH ST 1340 S STEWART AVE 1419 W 113TH PL 10757 S GLENROY AVE 327 W 109TH ST 10940 S BISHOP ST 328 W 110TH ST 11940 S PARNELL AVE 11419 W 113TH ST 11590 S PARNELL AVE 11841 S GREEN ST 226 W 111TH ST 11590 S PARNELL AVE 11841 S GREEN ST 226 W 111TH ST 12138 S UNION AVE 638 W 120TH ST 1099 S UNION AVE 609 W 119TH ST 10939 S UNION AVE | Owned by City - | POS-1 RS-3 RM-5 PMD 10 PMD 10 RS-3 RS-2 RS-3 PMD 10 RT-4 RS-3 PMD 10 RT-4 RS-3 RS-3 RS-3 RS-3 RS-3 RS-3 RS-3 RS-3 | 33 AVONDALE 33 AVONDALE 33 AVONDALE 34 AVONDALE 34 AVONDALE 34 AVONDALE 34 WEST PULLMAN 36 WEST PULLMAN 37 WEST PULLMAN 38 WEST PULLMAN 39 WEST PULLMAN 30 WEST PULLMAN 30 WEST PULLMAN 31 WEST PULLMAN 32 WEST PULLMAN 34 ROSELAND 34 ROSELAND 34 ROSELAND 34 ROSELAND 34 ROSELAND 34 ROSELAND 34 MORGAN PARK 35 MORGAN PARK 36 MORGAN PARK 37 MORGAN PARK 38 MORGAN PARK 39 MORGAN PARK 30 ROSELAND 31 ROSELAND 32 ROSELAND 34 ROSELAND 34 ROSELAND 35 ROSELAND 36 ROSELAND 37 ROSELAND 38 ROSELAND 39 MORGAN PARK 39 ROSELAND 30 MORGAN PARK 30 ROSELAND 31 MORGAN PARK 31 ROSELAND 32 MORGAN PARK 33 ROSELAND 34 MORGAN PARK 36 ROSELAND 37 ROSELAND 38 MORGAN PARK 39 ROSELAND 30 MORGAN PARK 31 ROSELAND 31 MORGAN PARK 32 ROSELAND 33 MORGAN PARK 34 ROSELAND 34 WEST PULLMAN | Unverified Unverified Unverified Verified Verified Verified Verified Verified Verified Verified Verified Unverified Unver | 11/30/1982 - 7/10/2002 - 6/2/2010 - 5/24/2013 |
| 14-31-112-001-0000 13-24-402-002-0000 13-12-316-033-0000 25-29-203-002-0000 25-28-101-033-0000 25-28-101-033-0000 25-28-101-035-0000 25-28-101-035-0000 25-28-101-035-0000 25-28-101-035-0000 25-28-101-035-0000 25-28-101-035-0000 25-28-101-035-0000 25-28-101-035-0000 25-28-101-035-0000 25-28-101-035-0000 25-28-101-035-0000 25-28-101-035-0000 25-28-101-035-0000 25-28-101-035-0000 25-101-035-0000 25-101-035-0000 25-101-035-0000 25-101-035-0000 25-101-035-0000 25-101-035-0000 25-101-035-0000 25-101-035-0000 25-101-035-0000 25-101-035-0000 25-101-035-0000 25-101-035-0000 25-101-035-0000 25-101-035-0000 25-101-035-0000 25-101-035-0000 25-101-035-0000 25-101-035-0000 25-101-035-0000 25-101-035-0000 25-101-035-0000 25-101-035-00000 25-101-035-00000 25-101-035-000000 25-101-035-00000 25-101-035-000000 25-101-035-000000000000000000000000000000 | 2346 W PALMER ST 2554 W BELMONT AVE 3012 N ALBANY AVE 4815 N SACRAMENTO AVE 915 W 120TH ST 12130 S GREEN ST 11934 S UNION AVE 334 W 104TH PL 147 W 118TH ST 12137 S HALSTED ST 11119 S ASHLAND AVE 321 W 111TH PL 850 W 122ND ST 342 W 110TH PL 12111 S GREEN ST 640 W 120TH ST 11928 S STEWART AVE 12020 S LOWE AVE 12014 S LOWE AVE 12014 S LOWE AVE 12014 S LOWE AVE 12014 S LOWE AVE 11313 W 106TH PL 312 W 109TH ST 11340 S STEWART AVE 1419 W 113TH PL 10757 S GLENROY AVE 327 W 109TH ST 10917 S WENTWORTH AVE 29 W 112TH ST 10940 S BISHOP ST 328 W 110TH PL 253 W 110TH PL 253 W 110TH ST 330 W 105TH ST 1419 W 110TH ST 330 W 105TH ST 11950 S PARNELL AVE 11841 S GREEN ST 226 W 111TH ST 355 W 119TH ST 12138 S UNION AVE 638 W 120TH ST | Owned by City | POS-1 RS-3 RM-5 PMD 10 PMD 10 RS-3 RS-2 RS-3 PMD 10 RT-4 RS-3 PMD 10 RT-4 RS-3 RS-3 RS-3 RS-3 RS-2 RS-2 RS-2 RS-2 RS-2 RS-2 RS-2 RS-2 | 33 AVONDALE 33 AVONDALE 33 ALBANY PARK 34 WEST PULLMAN 36 WEST PULLMAN 37 WEST PULLMAN 38 WEST PULLMAN 39 WEST PULLMAN 30 WEST PULLMAN 30 WEST PULLMAN 31 WEST PULLMAN 32 WEST PULLMAN 34 ROSELAND 34 ROSELAND 35 ROSELAND 36 ROSELAND 37 ROSELAND 38 ROSELAND 39 ROSELAND 30 WEST PULLMAN 30 WEST PULLMAN 31 WEST PULLMAN 32 WEST PULLMAN 34 WORGAN PARK 35 ROSELAND 36 ROSELAND 37 ROSELAND 38 WEST PULLMAN 39 WEST PULLMAN 30 WEST PULLMAN 31 WEST PULLMAN 32 WEST PULLMAN 33 WEST PULLMAN 34 WEST PULLMAN | Unverified Unverified Unverified Verified Verified Verified Verified Unverified Unverified Verified Verified Unverified U | 11/30/1982 - 7/10/2002 - 6/2/2010 - 5/24/2013 |

| 25-29-210-032-0000 25-28-125-021-0000 | | | | | | |
|----------------------------------------------------------------------------------------------------------------------------------------------------------------------------------------------------------------------------------------------------------------------------------------------------------------------------------------------------------------------------------------------------------------------------------------------------------------------------------------------------------------------------------------------------------------------------------------------------------------------------------------------------------------------------------------------------------------------------------------------------------------------------------------------------------------------------------------------------------------------------------------------------------------------------------------------------------------------------------------------------------------------------------------------------------------------------------------------------------------------------------------------------------------------------------------------------------------------------------------------------------------------------------------------------------------------------------------------------------------------------------------------------------------------------------------------------------------------------------------------------------------------------------------------------------------------------------------------------------------------------------------------------------------------------------------------------------------------------------------------------------------------------------------------------------------------------------------------------------------------------------------------------------------------------------------------------------------|--------------------------------------------------------------------------------------------------------------------------------------------------------------------------------------------------------------------------------------------------------------------------------------------------------------------------------------------------------------------------------------------------------------------------------------------------------------------------------------------------------------------------------------------------------------------------------------------------------------------------------------------------------------------------------------------------------------------------------------------------------------------------------------------------------------------------------------------------------------------------------------------------------------------------------------------------------------------------------------------------------------------------------------------------------------------------------------------------------------------------------------------------------------------------------------------------------------------------------------------------------------------------------------------------------------------------------------------------------------------------------------------------------------------------------------------------------------------------------------------------------------------------------------------------------------------------------------------------------------------------------------------------------------------------------------------------------------------------------------------------------------------------------------------------------------------------------------------------------------------------------------------------------------------------------------------------------------------------------------------------------------------------------------------------------------------------------------------------------------------------------|---------------------------------------------------------------------------------------------------------------------------------------------------------------------------------------------------------------------------------------------------------------------------------------------------------------------------------------------------------------------------------------------------------------------------------------------------------------------------------------------------------------------------------------------------------------------------------------------------------------------------------------------------------------------------------------------------------------------------------------------------------------------------------------------------------------------------------------------------------------------------------------------------------------------------------------------------------------------------------------------------------------------------------------------------------------------------------------------------------------------------------------------------------------------------------------------------------------------------------------------------------------------------------------------------------------------------------|----------------------------------------------------------------------------------------------------------------------------------------------------------------------------------------------------------------------------------------------------------------|--------------------------------------------------------------------------------------------------------------------------------------------------------------------------------------------------------------------------------------------------------------------------------------------------------------------------------------------------------------------------------------------------------------------------------------------------------------------------------------------------------------------------------------------------------------------------------------------------------------------------------------------------------------------------------------------------------------------------------------------------------------------------------------------------------------------------------------------------------------------------------------------------------------------------------------------------------------------------------------------------------------------------------------------------------------------------------------------------------------------------------------------------------------------------------------------------------------------------------------------------------------------------------------------------------------------------------------------------------------------------------------------------------------------------------------------------------------------------------------------------------------------------------------------------------------------------------------------------------------------------------------------------------------------------------------------------------------------------------------------------------------------------------------------------------------------------------------------------------------------------------------------------------------------------------------------------------------------------------------------------------------------------------------------------------------------------------------------------------------------------------|--------------------------------------------------------------------------------------------------------------------------------------------------------------------------------------------------------------------------------------------------------------------------------------------------------------------------------------------------------------------------------------------------------------------------------------------------------------------------------------------------------------------------------------------------------------------------------------------------------------------------------------------------------------------------------------------------------------------------------------------------------------------------------------------------------------------------------------------------------------------------------------------------------------------------------------------------------------------------------------------------------------------------------------------------------------------------------------------------------------------------------------------------------------------------------------------------------------------------------------------------------------------------------------------------------------------------------------------------------------------------------------------------------------------------------------------------------------------------------------------------------------------------------------------------------------------------------------------------------------------------------------------------------------------------------------------------------------------------------------------------------------------------------------------------------------------------------------------------------------------------------------------------------------------------------------------------------------------------------------------------------------------------------------------------------------------------------------------------------------------------------|----------------------------|
| 25-28-125-021-0000 | 12134 S HALSTED ST | Owned by City - | M1-1 | 34 WEST PULLMAN | Unverified - | = |
| | 12220 S UNION AVE | Owned by City - | RS-3 | 34 WEST PULLMAN | Unverified - | - |
| 25-28-101-036-0000 | 11942 S UNION AVE | Owned by City - | RS-3 | 34 WEST PULLMAN | Unverified - | - |
| 25-16-214-013-0000 | 10539 S LA SALLE ST | Owned by City - | RS-3 | 34 ROSELAND | Unverified - | - |
| 25-16-402-009-0000 | 231 W 107TH PL | Owned by City - | RS-2 | 34 ROSELAND | Unverified - | _ |
| 25-16-406-033-0000 | 10736 S STATE ST | Owned by City - | RS-3 | 34 ROSELAND | Unverified - | _ |
| 25-16-411-012-0000 | | | RS-3 | 34 ROSELAND | Unverified - | |
| | 319 W 108TH PL | Owned by City - | | | | |
| 25-21-423-025-0000 | 11832 S PRINCETON AVE | Owned by City - | RS-3 | 34 WEST PULLMAN | Unverified - | = |
| 25-21-424-010-0000 | 11823 S PRINCETON AVE | Owned by City - | RS-3 | 34 WEST PULLMAN | Unverified - | - |
| 25-16-412-015-0000 | 215 W 108TH PL | Owned by City - | RS-3 | 34 ROSELAND | Unverified - | = |
| 25-16-416-001-0000 | 257 W 109TH ST | Owned by City - | RS-3 | 34 ROSELAND | Unverified - | - |
| 25-16-202-017-0000 | 105 W 103RD ST | Owned by City - | RS-3 | 34 ROSELAND | Unverified - | - |
| 25-21-320-003-0000 | 11747 S HALSTED ST | Owned by City - | RS-2 | 34 WEST PULLMAN | Unverified - | = |
| 25-16-209-034-0000 | 29 W 104TH PL | Owned by City - | RS-3 | 34 ROSELAND | Unverified - | _ |
| 25-16-427-006-0000 | 333 W 110TH PL | Owned by City - | RS-3 | 34 ROSELAND | Unverified - | _ |
| 25-16-428-006-0000 | 243 W 110TH PL | Owned by City - | RS-3 | 34 ROSELAND | Unverified - | _ |
| 25-29-209-037-0000 | 848 W 122ND ST | Owned by City - | PMD 10 | 34 WEST PULLMAN | Unverified - | |
| | | | | | | - |
| 25-28-110-008-0000 | 12021 S UNION AVE | Owned by City - | RS-3 | 34 WEST PULLMAN | | - |
| 25-21-229-053-0000 | 63 W 114TH ST | Owned by City - | RS-3 | 34 ROSELAND | Verified | 10/8/2002 - |
| 25-19-206-017-0000 | 1601 W PRYOR AVE | Owned by City - | RM-5 | 34 MORGAN PARK | Verified | 9/28/1996 - |
| 25-28-110-022-0000 | 643 W 120TH ST | Owned by City - | RT-4 | 34 WEST PULLMAN | Verified | 8/18/1999 - |
| 25-29-209-045-0000 | 12152 S GREEN ST | Owned by City - | PMD 10 | 34 WEST PULLMAN | Unverified - | - |
| 25-28-104-024-0000 | 558 W 120TH ST | Owned by City - | RT-4 | 34 WEST PULLMAN | Unverified - | - |
| 25-28-101-040-0000 | 11958 S UNION AVE | Owned by City - | RT-4 | 34 WEST PULLMAN | Unverified - | - |
| 25-28-109-002-0000 | 723 W 120TH ST | Owned by City - | RS-3 | 34 WEST PULLMAN | Unverified - | _ |
| 25-28-109-018-0000 | 12028 S UNION AVE | Owned by City - | RS-3 | 34 WEST PULLMAN | Unverified - | |
| | | | | | | - |
| 25-28-110-002-0000 | 653 W 120TH ST | Owned by City - | RT-4 | 34 WEST PULLMAN | Onvernica | = |
| 25-29-118-007-0000 | 12257 S ELIZABETH ST | Owned by City - | RS-2 | 34 WEST PULLMAN | Unverified - | - |
| 25-28-111-005-0000 | 12013 S LOWE AVE | Owned by City - | RS-3 | 34 WEST PULLMAN | Unverified - | = |
| 25-28-118-007-0000 | 12119 S UNION AVE | Owned by City - | RS-3 | 34 WEST PULLMAN | Unverified - | - |
| 25-17-320-010-0000 | 1235 W 109TH ST | Owned by City - | RS-3 | 34 MORGAN PARK | Verified | 7/18/2006 - |
| 25-16-213-024-0000 | 10563 S WENTWORTH AVE | Owned by City - | RS-3 | 34 ROSELAND | Unverified - | - |
| 25-16-213-045-0000 | 10534 S LA SALLE ST | Owned by City - | RS-3 | 34 ROSELAND | Unverified - | - |
| 25-21-403-021-0000 | 11541 S YALE AVE | Owned by City - | RS-3 | 34 WEST PULLMAN | Unverified - | _ |
| 25-16-215-029-0000 | 10500 S LAFAYETTE AVE | Owned by City - | RS-3 | 34 ROSELAND | Unverified - | - |
| | | | | | | - |
| 25-16-404-028-0000 | 10728 S PERRY AVE | Owned by City - | RS-3 | 34 ROSELAND | Unverified - | - |
| 25-20-102-040-0000 | 1428 W 112TH ST | Owned by City - | RS-2 | 34 MORGAN PARK | Unverified - | - |
| 25-21-200-017-0000 | 334 W 111TH PL | Owned by City - | RS-3 | 34 ROSELAND | Unverified - | - |
| 25-21-200-023-0000 | 314 W 111TH PL | Owned by City - | RS-3 | 34 ROSELAND | Unverified - | = |
| 25-20-113-021-0000 | 11307 S LAFLIN ST | Owned by City - | RS-2 | 34 MORGAN PARK | Unverified - | - |
| 25-16-419-029-0000 | 304 W 110TH ST | Owned by City - | RS-3 | 34 ROSELAND | Unverified - | _ |
| 25-16-420-017-0000 | 217 W 109TH PL | Owned by City - | RS-3 | 34 ROSELAND | Unverified - | _ |
| | | | | | | - |
| 25-16-420-038-0000 | 218 W 110TH ST | Owned by City - | RS-3 | 34 ROSELAND | Unverified - | = |
| 25-16-420-039-0000 | 212 W 110TH ST | Owned by City - | RS-3 | 34 ROSELAND | Unverified - | - |
| 25-21-206-004-0000 | 137 W 111TH PL | Owned by City - | RS-3 | 34 ROSELAND | Unverified - | - |
| 25-16-202-008-0000 | 135 W 103RD ST | Owned by City - | RS-3 | 34 ROSELAND | Unverified - | - |
| 25-16-202-064-0000 | 36 W 103RD PL | Owned by City - | RS-3 | 34 ROSELAND | Unverified - | = |
| 25-16-426-031-0000 | 11002 S STATE ST | Owned by City - | RS-3 | 34 ROSELAND | Unverified - | _ |
| 25-16-426-040-0000 | 15 W 110TH ST | Owned by City - | RS-3 | 34 ROSELAND | Unverified - | - |
| 25-16-423-023-0000 | 338 W 110TH PL | Owned by City - | RS-3 | 34 ROSELAND | Unverified - | _ |
| 25-28-101-027-0000 | 11920 S UNION AVE | Owned by City - | RS-3 | 34 WEST PULLMAN | Unverified - | |
| | | | | | | 4/25/2002 - |
| 25-28-111-003-0000 | 615 W 120TH ST | Owned by City - | RT-4 | 34 WEST PULLMAN | Verified | ,,, |
| 25-19-414-035-0000 | 11848 S WATKINS AVE | Owned by City - | RS-2 | 34 MORGAN PARK | Verified | 1/30/2013 - |
| 25-21-106-006-0000 | 437 W 111TH ST | Owned by City - | C1-1 | 34 ROSELAND | Verified | 1/27/2004 - |
| 25-16-427-001-0000 | 356 W 111TH ST | Owned by City - | M1-1 | 34 ROSELAND | Unverified - | - |
| | | | DC 2 | | Varified | 3/3/2009 - |
| 25-16-426-045-0000 | 11011 S PERRY AVE | Owned by City - | RS-3 | 34 ROSELAND | Verified | |
| | | Owned by City - Owned by City - | RS-3 | | | |
| 25-16-422-037-0000 | 10948 S STATE ST | Owned by City - | RS-3 | 34 ROSELAND | Partially Verified | 7/14/2010 - |
| 25-16-422-037-0000 25-29-209-035-0000 | 10948 S STATE ST 854 W 122ND ST | Owned by City - Owned by City - | RS-3 PMD 10 | 34 ROSELAND 34 WEST PULLMAN | Partially Verified Unverified - | |
| 25-16-422-037-0000 25-29-209-035-0000 25-29-209-046-0000 | 10948 S STATE ST 854 W 122ND ST 12156 S GREEN ST | Owned by City - Owned by City - Owned by City - | RS-3 PMD 10 PMD 10 | 34 ROSELAND 34 WEST PULLMAN 34 WEST PULLMAN | Partially Verified Unverified - Unverified - | |
| 25-16-422-037-0000 25-29-209-035-0000 25-29-209-046-0000 25-29-209-007-0000 | 10948 S STATE ST 854 W 122ND ST 12156 S GREEN ST 12123 S PEORIA ST | Owned by City - Owned by City - Owned by City - Owned by City - | RS-3 PMD 10 PMD 10 PMD 10 | 34 ROSELAND 34 WEST PULLMAN 34 WEST PULLMAN 34 WEST PULLMAN | Partially Verified Unverified - Unverified - Unverified - | 7/14/2010 - - - - |
| 25-16-422-037-0000 25-29-209-035-0000 25-29-209-046-0000 25-29-209-007-0000 25-16-215-014-0000 | 10948 S STATE ST 854 W 122ND ST 12156 S GREEN ST 12123 S PEORIA ST 10545 S PERRY AVE | Owned by City - | RS-3 PMD 10 PMD 10 PMD 10 RS-3 | 34 ROSELAND 34 WEST PULLMAN 34 WEST PULLMAN 34 WEST PULLMAN 34 ROSELAND | Partially Verified Unverified - Unverified - Unverified - Verified | |
| 25-16-422-037-0000 25-29-209-035-0000 25-29-209-046-0000 25-29-209-007-0000 25-16-215-014-0000 25-28-102-017-0000 | 10948 S STATE ST 854 W 122ND ST 12156 S GREEN ST 12123 S PEORIA ST 1054S S PERRY AVE 11935 S UNION AVE | Owned by City - | RS-3 PMD 10 PMD 10 PMD 10 RS-3 RS-3 | 34 ROSELAND 34 WEST PULLMAN 34 WEST PULLMAN 34 WEST PULLMAN 34 ROSELAND 34 WEST PULLMAN | Partially Verified Unverified - Unverified - Unverified - Verified Unverified - | 7/14/2010 - - - - |
| 25-16-422-037-0000 25-29-209-035-0000 25-29-209-046-0000 25-29-209-007-0000 25-16-215-014-0000 | 10948 S STATE ST 854 W 122ND ST 12156 S GREEN ST 12123 S PEORIA ST 10545 S PERRY AVE | Owned by City - | RS-3 PMD 10 PMD 10 PMD 10 RS-3 | 34 ROSELAND 34 WEST PULLMAN 34 WEST PULLMAN 34 WEST PULLMAN 34 ROSELAND | Partially Verified Unverified - Unverified - Unverified - Verified | 7/14/2010 - - - - |
| 25-16-422-037-0000 25-29-209-035-0000 25-29-209-046-0000 25-29-209-007-0000 25-16-215-014-0000 25-28-102-017-0000 | 10948 S STATE ST 854 W 122ND ST 12156 S GREEN ST 12123 S PEORIA ST 1054S S PERRY AVE 11935 S UNION AVE | Owned by City - | RS-3 PMD 10 PMD 10 PMD 10 RS-3 RS-3 | 34 ROSELAND 34 WEST PULLMAN 34 WEST PULLMAN 34 WEST PULLMAN 34 ROSELAND 34 WEST PULLMAN | Partially Verified Unverified - Unverified - Unverified - Verified Unverified - | 7/14/2010 - - - - |
| 25-16-422-037-0000 25-29-209-035-0000 25-29-209-046-0000 25-29-209-007-0000 25-16-215-014-0000 25-28-102-017-0000 25-28-102-017-0000 | 10948 S STATE ST 854 W 122ND ST 12156 S GREEN ST 12123 S PEORIA ST 10545 S PERRY AVE 11935 S UNION AVE 12022 S LOWE AVE | Owned by City - | RS-3 PMD 10 PMD 10 PMD 10 RS-3 RS-3 RS-3 | 34 ROSELAND 34 WEST PULLMAN 34 WEST PULLMAN 34 WEST PULLMAN 34 ROSELAND 34 WEST PULLMAN 34 WEST PULLMAN | Partially Verified Unverified - Unverified - Unverified - Verified Unverified - Unverified - Unverified - | 7/14/2010 - - - - |
| 25-16-422-037-0000 25-29-209-035-0000 25-29-209-046-0000 25-29-209-007-0000 25-16-215-014-0000 25-28-102-017-0000 25-28-110-031-0000 25-29-202-016-0000 | 10948 S STATE ST 854 W 122ND ST 12156 S GREEN ST 12123 S PEORIA ST 10545 S PERRY AVE 11935 S UNION AVE 12022 S LOWE AVE 846 W 120TH ST | Owned by City - | RS-3 PMD 10 PMD 10 PMD 10 RS-3 RS-3 RS-3 PMD 10 PMD 10 | 34 ROSELAND 34 WEST PULLMAN 34 WEST PULLMAN 34 WEST PULLMAN 34 ROSELAND 34 WEST PULLMAN 34 WEST PULLMAN 34 WEST PULLMAN | Partially Verified Unverified - Unverified - Unverified - Verified Unverified - Unverified - Unverified - Unverified - | 7/14/2010 - - - - |
| 25-16-422-037-0000 25-29-209-035-0000 25-29-209-046-0000 25-29-209-007-0000 25-16-215-014-0000 25-28-102-017-0000 25-28-10-031-0000 25-29-210-008-0000 | 10948 S STATE ST 854 W 122ND ST 12156 S GREEN ST 12123 S PEORIA ST 10545 S PERRY AVE 11935 S UNION AVE 12022 S LOWE AVE 846 W 120TH ST 12121 S GREEN ST | Owned by City - | RS-3 PMD 10 PMD 10 PMD 10 RS-3 RS-3 RS-3 | 34 ROSELAND 34 WEST PULLMAN 34 WEST PULLMAN 34 WEST PULLMAN 34 ROSELAND 34 WEST PULLMAN | Partially Verified Unverified - Unverified - Unverified - Verified Unverified - Unverified - Unverified - Unverified - Unverified - Unverified - | 7/14/2010 |
| 25-16-422-037-0000 25-29-209-035-0000 25-29-209-046-0000 25-29-209-007-0000 25-16-215-014-0000 25-28-110-031-0000 25-29-202-016-0000 25-29-210-005-0000 25-19-210-005-0000 25-19-210-005-0000 | 10948 S STATE ST 854 W 122ND ST 12156 S GREEN ST 12123 S PEORIA ST 10545 S PERRY AVE 11935 S UNION AVE 12022 S LOWE AVE 846 W 120TH ST 12121 S GREEN ST 10730 S PERRY AVE 11312 S HOMEWOOD AVE | Owned by City - | RS-3 PMD 10 PMD 10 PMD 10 RS-3 RS-3 RS-3 PMD 10 PMD 10 RS-3 RS-3 | 34 ROSELAND 34 WEST PULLMAN 34 WEST PULLMAN 34 WEST PULLMAN 34 ROSELAND 34 WEST PULLMAN 34 ROSELAND 34 MORGAN PARK | Partially Verified Unverified - Unverified - Unverified - Verified - Unverified - Unverified - Unverified - Unverified - Unverified - Verified Verified | 7/14/2010 |
| 25-16-422-037-0000 25-29-209-035-0000 25-29-209-046-0000 25-29-209-007-0000 25-16-215-014-0000 25-28-102-017-0000 25-28-110-031-0000 25-29-210-008-0000 25-19-210-008-0000 25-19-210-008-0000 25-19-210-008-0000 25-28-101-028-0000 25-28-101-028-0000 | 10948 S STATE ST 854 W 122ND ST 12156 S GREEN ST 12123 S PEORIA ST 12123 S PEORIA ST 10545 S PERRY AVE 11935 S UNION AVE 12022 S LOWE AVE 846 W 120TH ST 12121 S GREEN ST 10730 S PERRY AVE 11312 S HOMEWOOD AVE 11924 S UNION AVE | Owned by City - | RS-3 PMD 10 PMD 10 PMD 10 RS-3 RS-3 RS-3 PMD 10 PMD 10 RS-3 RS-3 RS-3 | 34 ROSELAND 34 WEST PULLMAN 34 WEST PULLMAN 34 WEST PULLMAN 34 ROSELAND 34 WEST PULLMAN 34 MOSELAND 34 MOSELAND 34 MORGAN PARK 34 WEST PULLMAN | Partially Verified Unverified - Unverified - Unverified - Verified Unverified - Unverified - Unverified - Unverified - Verified Verified Unverified - Verified Unverified - Verified Unverified | 7/14/2010 |
| 25-16-422-037-0000 25-29-209-035-0000 25-29-209-046-0000 25-29-209-007-0000 25-16-215-014-0000 25-28-102-017-0000 25-28-110-031-0000 25-29-202-016-0000 25-29-210-008-0000 25-16-404-029-0000 25-19-222-006-00000 25-28-110-028-0000 25-28-110-028-0000 25-28-110-1028-0000 | 10948 S STATE ST 854 W 122ND ST 12156 S GREEN ST 12123 S PEORIA ST 10545 S PERRY AVE 11935 S UNION AVE 12022 S LOWE AVE 846 W 120TH ST 12121 S GREEN ST 10730 S PERRY AVE 11312 S HOMEWOOD AVE 11324 S UNION AVE 755 W 118TH ST | Owned by City - | RS-3 PMD 10 PMD 10 RS-3 RS-3 PMD 10 PMD 10 RS-3 RS-3 RS-3 RS-3 C1-1 | 34 ROSELAND 34 WEST PULLMAN 34 WEST PULLMAN 34 WEST PULLMAN 36 ROSELAND 36 WEST PULLMAN 36 ROSELAND 36 MORGAN PARK 36 WEST PULLMAN 37 WEST PULLMAN 38 WEST PULLMAN | Partially Verified Unverified - Unverified - Unverified - Verified - Unverified - Unverified - Unverified - Unverified - Verified - Unverified - Verified Verified Verified Unverified - Unverified - Unverified - Unverified - Unverified - | 7/14/2010 |
| 25-16-422-037-0000 25-29-209-035-0000 25-29-209-046-0000 25-29-209-007-0000 25-16-215-014-0000 25-28-110-031-0000 25-28-110-031-0000 25-29-202-016-0000 25-29-202-016-0000 25-19-222-006-0000 25-19-222-006-0000 25-28-101-028-0000 25-21-2002-00000 25-21-2002-00000 25-21-2002-00000000000000000000000000000 | 10948 S STATE ST 854 W 122ND ST 12126 S GREEN ST 12123 S PEORIA ST 10545 S PERRY AVE 11935 S UNION AVE 12022 S LOWE AVE 846 W 120TH ST 12121 S GREEN ST 10730 S PERRY AVE 11312 S HOMEWOOD AVE 11924 S UNION AVE 755 W 118TH ST 344 W 116TH ST | Owned by City - | RS-3 PMD 10 PMD 10 PMD 10 RS-3 RS-3 PMD 10 PMD 10 PMD 10 RS-3 RS-3 RS-3 RS-3 RS-3 | 34 ROSELAND 34 WEST PULLMAN 34 MORGAN PARK 34 WEST PULLMAN 34 WEST PULLMAN 34 WEST PULLMAN 34 WEST PULLMAN | Partially Verified Unverified - Unverified - Unverified - Verified - Unverified - Unverified - Unverified - Verified - Verified Verified - Verified Verified Unverified - | 7/14/2010 |
| 25-16-422-037-0000 25-29-209-035-0000 25-29-209-046-0000 25-29-209-007-0000 25-16-215-014-0000 25-28-102-017-0000 25-28-110-031-0000 25-29-210-008-0000 25-19-210-008-0000 25-19-210-008-0000 25-28-101-028-0000 25-28-101-028-0000 25-28-101-028-0000 25-28-101-028-0000 25-21-327-002-0000 25-21-327-002-0000 25-21-327-002-0000 | 10948 S STATE ST 854 W 122ND ST 12156 S GREEN ST 12125 S PEORIA ST 10545 S PERRY AVE 11935 S UNION AVE 12022 S LOWE AVE 846 W 120TH ST 12121 S GREEN ST 10730 S PERRY AVE 11312 S HOMEWOOD AVE 11924 S UNION AVE 755 W 118TH ST 344 W 116TH ST 10565 S WENTWORTH AVE | Owned by City - | RS-3 PMD 10 PMD 10 RS-3 RS-3 PMD 10 PMD 10 PS-3 RS-3 RS-3 RS-3 RS-3 RS-3 RS-3 | 34 ROSELAND 34 WEST PULLMAN 34 WEST PULLMAN 34 WEST PULLMAN 34 ROSELAND 34 WEST PULLMAN 34 MOSELAND 34 MORGAN PARK 34 WEST PULLMAN | Partially Verified Unverified - Verified - Verified Unverified - | 7/14/2010 |
| 25-16-422-037-0000 25-29-209-035-0000 25-29-209-046-0000 25-29-209-007-0000 25-16-215-014-0000 25-28-102-017-0000 25-28-110-031-0000 25-29-210-008-0000 25-16-404-029-0000 25-19-212-008-0000 25-21-21-028-0000 25-21-21-008-0000 25-21-327-002-0000 25-21-327-002-0000 25-21-327-002-0000 25-21-327-002-0000 25-21-327-002-0000 25-21-327-002-0000 25-21-327-002-0000 | 10948 S STATE ST 854 W 122ND ST 12156 S GREEN ST 12123 S PEORIA ST 10545 S PERRY AVE 11935 S UNION AVE 12022 S LOWE AVE 846 W 120TH ST 12121 S GREEN ST 10730 S PERRY AVE 11312 S HOMEWOOD AVE 11924 S UNION AVE 755 W 118TH ST 344 W 116TH ST 10565 S WENTWORTH AVE 11804 S PEORIA ST | Owned by City - | RS-3 PMD 10 PMD 10 PMD 10 RS-3 RS-3 RS-3 PMD 10 PMD 10 RS-3 RS-3 RS-3 RS-3 RS-3 RS-3 | 34 ROSELAND 34 WEST PULLMAN 34 WEST PULLMAN 34 WEST PULLMAN 36 ROSELAND 36 WEST PULLMAN 37 WEST PULLMAN 37 WEST PULLMAN 38 ROSELAND 38 WEST PULLMAN 39 WEST PULLMAN 30 WEST PULLMAN 30 WEST PULLMAN 31 WEST PULLMAN 31 WEST PULLMAN | Partially Verified Unverified - Verified Verified Unverified - | 7/14/2010 |
| 25-16-422-037-0000 25-29-209-045-0000 25-29-209-046-0000 25-29-209-007-0000 25-16-215-014-0000 25-28-102-017-0000 25-28-110-031-0000 25-29-202-016-0000 25-29-202-016-0000 25-19-202-006-0000 25-19-202-006-0000 25-21-302-006-0000 25-21-302-006-0000 25-21-302-006000 25-21-302-0060000 25-21-302-0060000 25-21-302-006000000 25-21-302-00600000000000000000000000000000000 | 10948 S STATE ST 854 W 122ND ST 12156 S GREEN ST 12123 S PEORIA ST 10545 S PERRY AVE 11935 S UNION AVE 12022 S LOWE AVE 846 W 120TH ST 12121 S GREEN ST 10730 S PERRY AVE 11312 S HOMEWOOD AVE 11924 S UNION AVE 755 W 118TH ST 344 W 116TH ST 10565 S WENTWOOTTH AVE 11804 S PEORIA ST 808 W 119TH ST | Owned by City - | RS-3 PMD 10 PMD 10 PMD 10 RS-3 RS-3 RS-3 PMD 10 PMD 10 PMD 10 PMD 10 RS-3 RS-3 RS-3 C1-1 RS-3 RS-3 | 34 ROSELAND 34 WEST PULLMAN 34 MORGAN PARK 34 WEST PULLMAN | Partially Verified Unverified - Unverified - Unverified - Verified - Unverified - | 7/14/2010 |
| 25-16-422-037-0000 25-29-209-035-0000 25-29-209-046-0000 25-29-209-007-0000 25-16-215-014-0000 25-28-102-017-0000 25-28-110-031-0000 25-29-210-008-0000 25-16-404-029-0000 25-18-110-028-0000 25-28-110-028-0000 25-28-110-1028-0000 25-21-327-002-0000 25-21-327-002-0000 25-21-327-002-0000 25-21-327-002-0000 25-20-421-017-0000 25-20-421-031-0000 25-20-421-031-0000 25-20-421-031-0000 25-20-421-031-0000 | 10948 S STATE ST 854 W 122ND ST 12156 S GREEN ST 12125 S PEORIA ST 10545 S PERRY AVE 11935 S UNION AVE 12022 S LOWE AVE 846 W 120TH ST 12121 S GREEN ST 10730 S PERRY AVE 11312 S HOMEWOOD AVE 11924 S UNION AVE 755 W 118TH ST 144 W 116TH ST 10565 S WENTWORTH AVE 11804 S PEORIA ST 1080 W 119TH ST 10229 S UNION AVE | Owned by City - | RS-3 PMD 10 PMD 10 PMD 10 RS-3 RS-3 RS-3 PMD 10 PMD 10 RS-3 RS-3 C1-1 RS-3 RS-3 C1-1 RS-3 | 34 ROSELAND 34 WEST PULLMAN 34 WEST PULLMAN 34 WEST PULLMAN 34 ROSELAND 34 WEST PULLMAN 34 MOSELAND 34 MEST PULLMAN 34 WEST PULLMAN 34 ROSELAND 34 WEST PULLMAN | Partially Verified Unverified - Verified Verified Unverified - | 7/14/2010 |
| 25-16-422-037-0000 25-29-209-045-0000 25-29-209-046-0000 25-29-209-007-0000 25-16-215-014-0000 25-28-102-017-0000 25-28-110-031-0000 25-29-202-016-0000 25-29-202-016-0000 25-19-202-006-0000 25-19-202-006-0000 25-21-302-006-0000 25-21-302-006-0000 25-21-302-006000 25-21-302-0060000 25-21-302-0060000 25-21-302-006000000 25-21-302-00600000000000000000000000000000000 | 10948 S STATE ST 854 W 122ND ST 12156 S GREEN ST 12123 S PEORIA ST 10545 S PERRY AVE 11935 S UNION AVE 12022 S LOWE AVE 846 W 120TH ST 12121 S GREEN ST 10730 S PERRY AVE 11312 S HOMEWOOD AVE 11924 S UNION AVE 755 W 118TH ST 344 W 116TH ST 10565 S WENTWOOTTH AVE 11804 S PEORIA ST 808 W 119TH ST | Owned by City - | RS-3 PMD 10 PMD 10 PMD 10 RS-3 RS-3 RS-3 PMD 10 PMD 10 PMD 10 PM5-3 RS-3 RS-3 C1-1 RS-3 RS-3 | 34 ROSELAND 34 WEST PULLMAN 34 MORGAN PARK 34 WEST PULLMAN | Partially Verified Unverified - Unverified - Unverified - Verified - Unverified - | 7/14/2010 |
| 25-16-422-037-0000 25-29-209-035-0000 25-29-209-046-0000 25-29-209-007-0000 25-16-215-014-0000 25-28-102-017-0000 25-28-110-031-0000 25-29-210-008-0000 25-16-404-029-0000 25-18-110-028-0000 25-28-110-028-0000 25-28-110-1028-0000 25-21-327-002-0000 25-21-327-002-0000 25-21-327-002-0000 25-21-327-002-0000 25-20-421-017-0000 25-20-421-031-0000 25-20-421-031-0000 25-20-421-031-0000 25-20-421-031-0000 | 10948 S STATE ST 854 W 122ND ST 12156 S GREEN ST 12125 S PEORIA ST 10545 S PERRY AVE 11935 S UNION AVE 12022 S LOWE AVE 846 W 120TH ST 12121 S GREEN ST 10730 S PERRY AVE 11312 S HOMEWOOD AVE 11924 S UNION AVE 755 W 118TH ST 144 W 116TH ST 10565 S WENTWORTH AVE 11804 S PEORIA ST 1080 W 119TH ST 10229 S UNION AVE | Owned by City - | RS-3 PMD 10 PMD 10 PMD 10 RS-3 RS-3 RS-3 PMD 10 PMD 10 RS-3 RS-3 C1-1 RS-3 RS-3 C1-1 RS-3 | 34 ROSELAND 34 WEST PULLMAN 34 WEST PULLMAN 34 WEST PULLMAN 34 ROSELAND 34 WEST PULLMAN 34 MOSELAND 34 MEST PULLMAN 34 WEST PULLMAN 34 ROSELAND 34 WEST PULLMAN | Partially Verified Unverified - Verified Verified Unverified - | 7/14/2010 |
| 25-16-422-037-0000 25-29-209-035-0000 25-29-209-046-0000 25-29-209-007-0000 25-16-215-014-0000 25-28-102-017-0000 25-28-110-031-0000 25-29-210-008-0000 25-16-404-029-0000 25-19-222-006-00000 25-21-327-002-0000 25-21-327-002-0000 25-21-327-002-0000 25-21-327-002-0000 25-21-327-002-0000 25-21-327-002-0000 25-21-327-002-0000 25-21-327-002-0000 25-21-327-002-0000 25-20-328-00000 25-20-328-008-0000 25-20-328-008-0000 25-16-217-074-0000 | 10948 S STATE ST 854 W 122ND ST 12156 S GREEN ST 12123 S PEORIA ST 10545 S PERRY AVE 11935 S UNION AVE 12022 S LOWE AVE 846 W 120TH ST 12121 S GREEN ST 10730 S PERRY AVE 11312 S HOMEWOOD AVE 11312 S HOMEWOOD AVE 11924 S UNION AVE 755 W 118TH ST 344 W 116TH ST 10565 S WENTWORTH AVE 11804 S PEORIA ST 808 W 119TH ST 10229 S UNION AVE 216 W 107TH ST | Owned by City | RS-3 PMD 10 PMD 10 PMD 10 RS-3 RS-3 RS-3 PMD 10 PMD 10 RS-3 RS-3 C1-1 RS-3 RS-3 C1-1 RS-3 RS-3 | 34 ROSELAND 34 WEST PULLMAN 34 WEST PULLMAN 34 WEST PULLMAN 36 ROSELAND 37 WEST PULLMAN 36 WEST PULLMAN 37 WEST PULLMAN 38 ROSELAND 38 ROSELAND 39 WEST PULLMAN 30 WEST PULLMAN 30 WEST PULLMAN 31 WEST PULLMAN 31 WEST PULLMAN 32 WEST PULLMAN 33 WEST PULLMAN 34 WEST PULLMAN 34 WEST PULLMAN 34 WEST PULLMAN 35 WEST PULLMAN 36 WEST PULLMAN 37 WEST PULLMAN 38 WEST PULLMAN 39 WEST PULLMAN 30 WEST PULLMAN 30 WEST PULLMAN 31 WEST PULLMAN 32 WEST PULLMAN 33 WEST PULLMAN 34 WEST PULLMAN 34 WEST PULLMAN 35 WEST PULLMAN 36 WEST PULLMAN 37 WEST PULLMAN 38 WEST PULLMAN 39 WEST PULLMAN 30 WEST PULLMAN 30 WEST PULLMAN 31 WEST PULLMAN 32 WEST PULLMAN 33 WEST PULLMAN 34 WEST PULLMAN 35 WEST PULLMAN 36 WEST PULLMAN 37 WEST PULLMAN 37 WEST PULLMAN 38 WEST PULLMAN 39 WEST PULLMAN 30 WEST PULLMAN 30 WEST PULLMAN 31 WEST PULLMAN 31 WEST PULLMAN 32 WEST PULLMAN 33 WEST PULLMAN 34 WEST PULLMAN | Partially Verified Unverified - | 7/14/2010 |
| 25-16-422-037-0000 25-29-209-035-0000 25-29-209-046-0000 25-29-209-007-0000 25-16-215-014-0000 25-28-102-017-0000 25-28-110-031-0000 25-29-210-008-0000 25-16-404-029-0000 25-19-222-006-0000 25-21-327-002-0000 25-21-327-002-0000 25-21-327-002-0000 25-21-327-002-0000 25-21-327-002-0000 25-21-327-002-0000 25-16-213-023-0000 25-20-421-017-0000 25-16-213-023-0000 25-16-217-074-0000 25-16-217-074-0000 25-16-306-026-0000 25-16-306-026-00000 25-21-411-029-0000 | 10948 S STATE ST 854 W 122ND ST 12125 S GREEN ST 12123 S PEORIA ST 12123 S PEORIA ST 10545 S PERRY AVE 11935 S UNION AVE 12022 S LOWE AVE 846 W 120TH ST 12121 S GREEN ST 10730 S PERRY AVE 11924 S UNION AVE 11924 S UNION AVE 755 W 118TH ST 344 W 116TH ST 10565 S WENTWORTH AVE 11804 S PEORIA ST 1808 W 119TH ST 10224 S EGGLESTON AVE | Owned by City - | RS-3 PMD 10 PMD 10 PMD 10 RS-3 RS-3 RS-3 PMD 10 RS-3 RS-3 C1-1 RS-3 RS-3 C1-1 RS-3 RS-3 C5-1 RS-2 RS-2 RS-2 RS-2 RS-2 | 34 ROSELAND 34 WEST PULLMAN 34 WEST PULLMAN 34 WEST PULLMAN 34 ROSELAND 36 WEST PULLMAN 37 WEST PULLMAN 38 WEST PULLMAN 39 WEST PULLMAN 30 WEST PULLMAN 30 WEST PULLMAN 31 WEST PULLMAN 32 WEST PULLMAN 33 WEST PULLMAN 34 WEST PULLMAN 35 WEST PULLMAN 36 WEST PULLMAN 37 WEST PULLMAN 38 WEST PULLMAN 39 WEST PULLMAN 30 WEST PULLMAN 30 WEST PULLMAN 31 WEST PULLMAN 32 WEST PULLMAN 33 WEST PULLMAN 34 WEST PULLMAN 35 WEST PULLMAN 36 WEST PULLMAN 37 WEST PULLMAN 38 WEST PULLMAN 39 WEST PULLMAN 30 WEST PULLMAN 30 WEST PULLMAN 31 WEST PULLMAN 32 WEST PULLMAN 33 WEST PULLMAN 34 WEST PULLMAN 35 WEST PULLMAN 36 WEST PULLMAN 37 WEST PULLMAN 37 WEST PULLMAN 38 WEST PULLMAN 39 WEST PULLMAN 30 WEST PULLMAN 31 WEST PULLMAN 32 WEST PULLMAN 33 WEST PULLMAN 34 WEST PULLMAN 35 WEST PULLMAN 36 WEST PULLMAN 37 WEST PULLMAN 37 WEST PULLMAN 38 WEST PULLMAN 38 WEST PULLMAN 39 WEST PULLMAN 30 WEST PULLMAN | Partially Verified Unverified - Verified - Verified - Unverified - | 7/14/2010 |
| 25-16-422-037-0000 25-29-209-035-0000 25-29-209-046-0000 25-29-209-007-0000 25-16-215-014-0000 25-28-102-017-0000 25-28-110-031-0000 25-29-210-008-0000 25-16-404-029-0000 25-19-212-008-0000 25-21-327-002-0000 25-21-327-002-0000 25-21-327-002-0000 25-21-327-002-0000 25-21-327-002-0000 25-21-327-002-0000 25-21-36-21-302-30000 25-16-213-07-00000 25-16-213-07-00000 25-16-213-07-0000000000000000000000000000000000 | 10948 S STATE ST 854 W 122ND ST 12126 S GREEN ST 12123 S PEORIA ST 10545 S PERRY AVE 11935 S UNION AVE 12022 S LOWE AVE 846 W 120TH ST 12121 S GREEN ST 10730 S PERRY AVE 11312 S HOMEWOOD AVE 11312 S HOMEWOOD AVE 11924 S UNION AVE 755 W 118TH ST 344 W 116TH ST 10565 S WENTHOWTH AVE 11804 S PEORIA ST 808 W 119TH ST 10229 S UNION AVE 216 W 107TH ST 10724 S EGGLESTON AVE 11626 S VENTHOWTH AVE | Owned by City | RS-3 PMD 10 PMD 10 PMD 10 RS-3 RS-3 RS-3 PMD 10 PMD 10 RS-3 RS-3 C1-1 RS-3 RS-3 C1-1 RS-3 RS-3 C1-1 RS-3 RS-3 RS-3 C1-1 RS-3 RS-3 RS-3 C1-1 RS-2 RS-2 RS-2 RS-2 RS-3 RS-3 RS-3 RS-3 | 34 ROSELAND 34 WEST PULLMAN 34 WEST PULLMAN 34 WEST PULLMAN 36 ROSELAND 36 WEST PULLMAN 37 WEST PULLMAN 38 WEST PULLMAN 39 WEST PULLMAN 30 WEST PULLMAN 30 WEST PULLMAN 31 WEST PULLMAN 31 WEST PULLMAN | Partially Verified Unverified - | 7/14/2010 |
| 25-16-422-037-0000 25-29-209-035-0000 25-29-209-046-0000 25-29-209-007-0000 25-16-215-014-0000 25-28-102-017-0000 25-28-100-031-0000 25-29-209-016-0000 25-29-209-0000 25-16-404-029-0000 25-18-10-028-0000 25-21-327-002-0000 25-21-327-002-0000 25-21-410-035-0000 25-16-213-023-0000 25-16-213-023-0000 25-16-213-023-0000 25-16-213-023-0000 25-16-213-023-0000 25-16-213-023-0000 25-16-213-023-0000 25-16-213-023-0000 25-16-213-023-0000 25-16-213-023-0000 25-16-213-023-0000 25-16-213-023-0000 25-16-213-023-0000 25-16-214-11-029-0000 25-21-411-029-0000 25-21-426-038-0000 25-21-426-038-0000 | 10948 S STATE ST 854 W 122ND ST 12125 S GREEN ST 12123 S PEORIA ST 12123 S PEORIA ST 12123 S PEORIA ST 10545 S PERRY AVE 11935 S UNION AVE 12022 S LOWE AVE 846 W 120TH ST 12121 S GREEN ST 10730 S PERRY AVE 11932 S HOMEWOOD AVE 11924 S UNION AVE 755 W 118TH ST 344 W 116TH ST 10565 S WENTWORTH AVE 11804 S PEORIA ST 10229 S UNION AVE 216 W 107TH ST 10724 S EGGLESTON AVE 11626 S WENTWORTH AVE 1152 W 119TH ST 11818 S PERRY AVE | Owned by City - | RS-3 PMD 10 PMD 10 PMD 10 RS-3 RS-3 RS-3 PMD 10 PMD 10 RS-3 RS-3 C1-1 RS-3 RS-3 C1-1 RS-2 RS-2 RS-2 RS-2 RS-3 B1-1 RS-3 | 34 ROSELAND 34 WEST PULLMAN 34 WEST PULLMAN 34 WEST PULLMAN 34 ROSELAND 34 WEST PULLMAN | Partially Verified Unverified - | 7/14/2010 |
| 25-16-422-037-0000 25-29-209-035-0000 25-29-209-046-0000 25-29-209-007-0000 25-16-215-014-0000 25-28-102-017-0000 25-28-110-031-0000 25-29-210-008-0000 25-19-222-006-0000 25-19-222-006-0000 25-21-327-002-0000 25-21-327-002-0000 25-21-327-002-0000 25-21-327-002-0000 25-21-327-002-0000 25-21-327-002-0000 25-21-327-002-0000 25-21-327-002-0000 25-21-327-002-0000 25-21-410-038-0000 25-16-217-074-0000 25-21-426-038-0000 25-21-426-038-0000 25-21-427-019-0000 25-21-427-019-0000 25-21-427-019-0000 | 10948 S STATE ST 854 W 122ND ST 12125 S GREEN ST 12125 S PEORIA ST 10545 S PERRY AVE 11935 S UNION AVE 12022 S LOWE AVE 846 W 120TH ST 12121 S GREEN ST 10730 S PERRY AVE 11312 S HOMEWOOD AVE 11924 S UNION AVE 755 W 118TH ST 344 W 116TH ST 10565 S WENTWORTH AVE 11804 S PEORIA ST 808 W 119TH ST 10724 S EGGLESTON AVE 11626 S WENTWORTH AVE 1152 W 119TH ST 11818 S PERRY AVE 244 W 111TH PL | Owned by City - | RS-3 PMD 10 PMD 10 PMD 10 RS-3 RS-3 RS-3 PMD 10 RS-3 RS-3 C1-1 RS-3 RS-3 C1-1 RS-2 RS-2 RS-2 RS-2 RS-2 RS-2 RS-2 RS-3 B1-1 RS-3 RS-3 RS-3 | 34 ROSELAND 34 WEST PULLMAN 34 WEST PULLMAN 34 WEST PULLMAN 34 ROSELAND 34 WEST PULLMAN | Partially Verified Unverified - Verified - Verified - Unverified - | 7/14/2010 |
| 25-16-422-037-0000 25-29-209-045-0000 25-29-209-046-0000 25-29-209-007-0000 25-16-215-014-0000 25-28-102-017-0000 25-28-110-031-0000 25-29-210-008-0000 25-16-404-029-0000 25-19-212-008-0000 25-21-327-002-0000 25-21-327-002-0000 25-21-327-002-0000 25-21-327-002-0000 25-21-327-002-0000 25-21-327-002-0000 25-21-327-002-0000 25-21-327-002-0000 25-21-327-002-0000 25-21-400-035-00000 25-16-213-07-00000 25-21-4101-00000 25-21-41029-00000 25-21-41029-00000 25-21-41029-00000 25-21-41029-00000 25-21-41029-00000 25-21-41020-00000 25-21-41020-00000 25-21-41020-00000 25-21-41020-000000 25-21-41020-000000 25-21-41020-000000000000000000000000000000 | 10948 S STATE ST 854 W 122ND ST 12126 S GREEN ST 12123 S PEORIA ST 10545 S PERRY AVE 11935 S UNION AVE 12022 S LOWE AVE 846 W 120TH ST 12121 S GREEN ST 10730 S PERRY AVE 11312 S HOMEWOOD AVE 11312 S HOMEWOOD AVE 11312 S HOMEWOOD AVE 11324 S UNION AVE 755 W 118TH ST 344 W 116TH ST 10565 S WENTWORTH AVE 11804 S PEORIA ST 808 W 119TH ST 10229 S UNION AVE 216 W 107TH ST 10724 S EGGLESTON AVE 11526 S WENTWORTH AVE 152 W 119TH ST 11818 S PERRY AVE 244 W 111TH PL 10856 S WENTWORTH AVE | Owned by City | RS-3 PMD 10 PMD 10 PMD 10 RS-3 RS-3 RS-3 PMD 10 RS-3 RS-3 PMD 10 RS-3 RS-3 C1-1 RS-2 RS-2 RS-2 RS-2 RS-2 RS-3 RS-3 RS-3 RS-3 RS-3 RS-3 RS-3 RS-3 | 34 ROSELAND 34 WEST PULLMAN 34 WEST PULLMAN 34 WEST PULLMAN 36 ROSELAND 36 WEST PULLMAN 37 WEST PULLMAN 38 WEST PULLMAN 39 WEST PULLMAN 30 WEST PULLMAN 30 WEST PULLMAN 31 WEST PULLMAN 32 WEST PULLMAN 33 WEST PULLMAN 34 WEST PULLMAN 34 WEST PULLMAN 36 WEST PULLMAN 37 WEST PULLMAN 37 WEST PULLMAN 38 WEST PULLMAN 39 WEST PULLMAN 30 WEST PULLMAN 30 WEST PULLMAN 31 WEST PULLMAN 32 WEST PULLMAN 33 ROSELAND | Partially Verified Unverified - | 7/14/2010 |
| 25-16-422-037-0000 25-29-209-035-0000 25-29-209-046-0000 25-29-209-007-0000 25-16-215-014-0000 25-28-102-017-0000 25-28-100-031-0000 25-29-210-008-0000 25-19-222-006-0000 25-19-222-006-0000 25-28-101-028-0000 25-28-101-028-0000 25-21-327-002-0000 25-21-327-002-0000 25-21-410-035-0000 25-16-213-023-0000 25-16-213-023-0000 25-16-213-023-0000 25-16-213-023-0000 25-16-213-023-0000 25-16-217-074-0000 25-16-217-074-0000 25-21-421-019-0000 25-21-421-019-0000 25-21-421-019-0000 25-21-421-019-0000 25-21-421-019-0000 25-21-421-019-0000 25-21-421-019-0000 25-21-421-019-0000 25-21-421-019-00000 25-21-421-019-00000 25-21-421-019-00000 25-21-421-019-00000 25-21-421-019-00000 25-21-421-019-00000 25-21-421-019-00000 25-21-421-019-00000 25-21-421-019-00000 | 10948 S STATE ST 854 W 122ND ST 12126 S GREEN ST 12123 S PEORIA ST 10545 S PERRY AVE 11935 S UNION AVE 12022 S LOWE AVE 846 W 120TH ST 12121 S GREEN ST 10730 S PERRY AVE 11924 S UNION AVE 11924 S UNION AVE 755 W 118TH ST 344 W 116TH ST 10565 S WENTWORTH AVE 11804 S PEORIA ST 10229 S UNION AVE 216 W 107TH ST 10724 S EGGLESTON AVE 11526 S WENTWORTH AVE 11528 S PERRY AVE 244 W 111TH PL 10856 S WENTWORTH AVE | Owned by City - | RS-3 PMD 10 PMD 10 PMD 10 RS-3 RS-3 RS-3 PMD 10 RS-3 RS-3 RS-3 C1-1 RS-3 RS-3 C1-1 RS-2 RS-2 RS-2 RS-2 RS-3 B1-1 RS-3 RS-3 RS-3 RS-3 RS-3 RS-3 RS-3 RS-3 | 34 ROSELAND 34 WEST PULLMAN 34 WEST PULLMAN 34 WEST PULLMAN 34 ROSELAND 34 WEST PULLMAN 34 MOSELAND 36 MOSELAND 37 WEST PULLMAN 38 WEST PULLMAN 39 WEST PULLMAN 30 WEST PULLMAN 30 WEST PULLMAN 31 WEST PULLMAN 32 WEST PULLMAN 34 WEST PULLMAN 36 WEST PULLMAN 37 WEST PULLMAN 38 WEST PULLMAN 39 WEST PULLMAN 30 WEST PULLMAN 30 WEST PULLMAN 31 WEST PULLMAN 32 WEST PULLMAN 33 WEST PULLMAN 34 ROSELAND 34 ROSELAND 34 ROSELAND | Partially Verified Unverified - Verified - Unverified - | 7/14/2010 |
| 25-16-422-037-0000 25-29-209-035-0000 25-29-209-046-0000 25-29-209-047-0000 25-16-215-014-0000 25-28-102-017-0000 25-28-110-031-0000 25-29-210-008-0000 25-16-404-029-0000 25-19-222-006-0000 25-21-327-002-0000 25-21-327-002-0000 25-21-327-002-0000 25-21-327-002-0000 25-21-327-002-0000 25-21-327-002-0000 25-16-213-023-0000 25-16-213-023-0000 25-16-211-023-0000 25-16-217-074-0000 25-16-217-074-0000 25-21-426-038-0000 25-21-427-019-0000 25-21-427-019-0000 25-21-427-019-0000 25-21-427-019-0000 25-21-427-019-0000 25-21-427-019-0000 25-21-427-019-0000 25-21-427-019-0000 25-21-427-019-0000 25-21-427-019-0000 25-21-410-023-0000 25-16-412-040-00000 25-16-412-040-00000 25-16-414-042-00000 25-16-414-041-00000 | 10948 S STATE ST 854 W 122ND ST 12126 S GREEN ST 12123 S PEORIA ST 10545 S PERRY AVE 11935 S UNION AVE 12022 S LOWE AVE 846 W 120TH ST 12121 S GREEN ST 10730 S PERRY AVE 11312 S HOMEWOOD AVE 11924 S UNION AVE 755 W 118TH ST 344 W 116TH ST 10565 S WENTWORTH AVE 11804 S PEORIA ST 808 W 119TH ST 10724 S EGGLESTON AVE 11626 S WENTWORTH AVE 11526 S GENTHORTH AVE 11526 S WENTWORTH AVE 11526 S WENTWORTH AVE 11527 S THE STEPPE S THE STEPP | Owned by City - | RS-3 PMD 10 PMD 10 PMD 10 RS-3 RS-3 RS-3 PMD 10 RS-3 RS-3 C1-1 RS-3 RS-3 C1-1 RS-2 RS-2 RS-2 RS-2 RS-2 RS-2 RS-3 B1-1 RS-3 RS-3 RS-3 RS-3 RS-3 RS-3 RS-3 RS-3 | 34 ROSELAND 34 WEST PULLMAN 34 WEST PULLMAN 34 WEST PULLMAN 34 ROSELAND 34 WEST PULLMAN 34 MOSELAND 34 MOSELAND 34 WEST PULLMAN 36 WEST PULLMAN 37 WEST PULLMAN 38 WEST PULLMAN 39 WEST PULLMAN 30 WEST PULLMAN 31 WEST PULLMAN 34 WEST PULLMAN 36 ROSELAND 37 ROSELAND 37 ROSELAND 38 ROSELAND 38 ROSELAND 38 ROSELAND | Partially Verified Unverified - Verified - Verified - Unverified - | 7/14/2010 |
| 25-16-422-037-0000 25-29-209-035-0000 25-29-209-046-0000 25-29-209-007-0000 25-16-215-014-0000 25-28-102-017-0000 25-28-100-031-0000 25-29-210-008-0000 25-19-222-006-0000 25-19-222-006-0000 25-28-101-028-0000 25-28-101-028-0000 25-21-327-002-0000 25-21-327-002-0000 25-21-410-035-0000 25-16-213-023-0000 25-16-213-023-0000 25-16-213-023-0000 25-16-213-023-0000 25-16-213-023-0000 25-16-217-074-0000 25-16-217-074-0000 25-21-421-019-0000 25-21-421-019-0000 25-21-421-019-0000 25-21-421-019-0000 25-21-421-019-0000 25-21-421-019-0000 25-21-421-019-0000 25-21-421-019-0000 25-21-421-019-00000 25-21-421-019-00000 25-21-421-019-00000 25-21-421-019-00000 25-21-421-019-00000 25-21-421-019-00000 25-21-421-019-00000 25-21-421-019-00000 25-21-421-019-00000 | 10948 S STATE ST 854 W 122ND ST 12126 S GREEN ST 12123 S PEORIA ST 10545 S PERRY AVE 11935 S UNION AVE 12022 S LOWE AVE 846 W 120TH ST 12121 S GREEN ST 10730 S PERRY AVE 11924 S UNION AVE 11924 S UNION AVE 755 W 118TH ST 344 W 116TH ST 10565 S WENTWORTH AVE 11804 S PEORIA ST 10229 S UNION AVE 216 W 107TH ST 10724 S EGGLESTON AVE 11526 S WENTWORTH AVE 11528 S PERRY AVE 244 W 111TH PL 10856 S WENTWORTH AVE | Owned by City - | RS-3 PMD 10 PMD 10 PMD 10 RS-3 RS-3 RS-3 PMD 10 RS-3 RS-3 RS-3 C1-1 RS-3 RS-3 C1-1 RS-2 RS-2 RS-2 RS-2 RS-3 B1-1 RS-3 RS-3 RS-3 RS-3 RS-3 RS-3 RS-3 RS-3 | 34 ROSELAND 34 WEST PULLMAN 34 WEST PULLMAN 34 WEST PULLMAN 34 ROSELAND 34 WEST PULLMAN 34 MOSELAND 36 MOSELAND 37 WEST PULLMAN 38 WEST PULLMAN 39 WEST PULLMAN 30 WEST PULLMAN 30 WEST PULLMAN 31 WEST PULLMAN 32 WEST PULLMAN 34 WEST PULLMAN 36 WEST PULLMAN 37 WEST PULLMAN 38 WEST PULLMAN 39 WEST PULLMAN 30 WEST PULLMAN 30 WEST PULLMAN 31 WEST PULLMAN 32 WEST PULLMAN 33 WEST PULLMAN 34 ROSELAND 34 ROSELAND 34 ROSELAND | Partially Verified Unverified - Verified - Unverified - | 7/14/2010 |
| 25-16-422-037-0000 25-29-209-035-0000 25-29-209-046-0000 25-29-209-047-0000 25-16-215-014-0000 25-28-102-017-0000 25-28-110-031-0000 25-29-210-008-0000 25-16-404-029-0000 25-19-222-006-0000 25-21-327-002-0000 25-21-327-002-0000 25-21-327-002-0000 25-21-327-002-0000 25-21-327-002-0000 25-21-327-002-0000 25-16-213-023-0000 25-16-213-023-0000 25-16-211-023-0000 25-16-217-074-0000 25-16-217-074-0000 25-21-426-038-0000 25-21-427-019-0000 25-21-427-019-0000 25-21-427-019-0000 25-21-427-019-0000 25-21-427-019-0000 25-21-427-019-0000 25-21-427-019-0000 25-21-427-019-0000 25-21-427-019-0000 25-21-427-019-0000 25-21-410-023-0000 25-16-412-040-00000 25-16-412-040-00000 25-16-414-042-00000 25-16-414-041-00000 | 10948 S STATE ST 854 W 122ND ST 12126 S GREEN ST 12123 S PEORIA ST 10545 S PERRY AVE 11935 S UNION AVE 12022 S LOWE AVE 846 W 120TH ST 12121 S GREEN ST 10730 S PERRY AVE 11312 S HOMEWOOD AVE 11924 S UNION AVE 755 W 118TH ST 344 W 116TH ST 10565 S WENTWORTH AVE 11804 S PEORIA ST 808 W 119TH ST 10724 S EGGLESTON AVE 11626 S WENTWORTH AVE 11526 S GENTHORTH AVE 11526 S WENTWORTH AVE 11526 S WENTWORTH AVE 11527 S THE STEPPE S THE STEPP | Owned by City - | RS-3 PMD 10 PMD 10 PMD 10 RS-3 RS-3 RS-3 PMD 10 RS-3 RS-3 C1-1 RS-3 RS-3 C1-1 RS-2 RS-2 RS-2 RS-2 RS-2 RS-2 RS-2 RS-3 B1-1 RS-3 RS-3 RS-3 RS-3 RS-3 RS-3 RS-3 RS-3 | 34 ROSELAND 34 WEST PULLMAN 34 WEST PULLMAN 34 WEST PULLMAN 34 ROSELAND 34 WEST PULLMAN 34 MOSELAND 34 MOSELAND 34 WEST PULLMAN 36 WEST PULLMAN 37 WEST PULLMAN 38 WEST PULLMAN 39 WEST PULLMAN 30 WEST PULLMAN 31 WEST PULLMAN 34 WEST PULLMAN 36 ROSELAND 37 ROSELAND 37 ROSELAND 38 ROSELAND 38 ROSELAND 38 ROSELAND | Partially Verified Unverified - Verified - Verified - Unverified - | 7/14/2010 |
| 25-16-422-037-0000 25-29-209-045-0000 25-29-209-046-0000 25-29-209-07-0000 25-16-215-014-0000 25-28-102-017-0000 25-28-110-031-0000 25-28-110-031-0000 25-29-210-008-0000 25-16-404-029-0000 25-13-22-005-0000 25-21-327-002-0000 25-21-327-002-0000 25-21-327-002-0000 25-21-327-002-0000 25-21-327-002-0000 25-21-327-002-0000 25-21-327-002-0000 25-16-213-008-0000 25-16-213-008-0000 25-16-213-008-0000 25-16-217-074-0000 25-16-213-012-00000 25-16-11-028-00000 25-16-11-028-00000 25-16-11-028-00000 25-16-11-028-00000 25-16-410-028-00000 25-16-411-028-00000 25-16-411-0128-00000 25-16-411-0128-00000 25-16-411-017-00000 25-16-411-017-000000 25-16-411-017-0000000 25-16-412-040-00000 25-16-412-040-00000 25-16-412-040-00000 25-16-412-040-00000 | 10948 S STATE ST 854 W 122ND ST 12126 S GREEN ST 12123 S PEORIA ST 10545 S PERRY AVE 11935 S UNION AVE 12022 S LOWE AVE 846 W 120TH ST 12121 S GREEN ST 10730 S PERRY AVE 11312 S HOMEWOOD AVE 11312 S HOMEWOOD AVE 11924 S UNION AVE 755 W 118TH ST 344 W 116TH ST 10565 S WENTWORTH AVE 11804 S PEORIA ST 808 W 119TH ST 10229 S UNION AVE 216 W 107TH ST 10724 S EGGLESTON AVE 11526 S WENTWORTH AVE 11526 S WENTWORTH AVE 11818 S PERRY AVE 244 W 111TH PL 10856 S WENTWORTH AVE 20 W 109TH ST 309 W 109TH ST 309 W 109TH ST | Owned by City | RS-3 PMD 10 PMD 10 PMD 10 RS-3 RS-3 RS-3 PMD 10 RS-3 RS-3 PMD 10 RS-3 RS-3 C1-1 RS-3 RS-3 C1-1 RS-3 RS-3 C1-1 RS-2 RS-2 RS-2 RS-2 RS-2 RS-2 RS-3 RS-3 RS-3 RS-3 RS-3 RS-3 RS-3 RS-3 | 34 ROSELAND 34 WEST PULLMAN 34 WEST PULLMAN 34 WEST PULLMAN 36 ROSELAND 36 WEST PULLMAN 37 WEST PULLMAN 38 WEST PULLMAN 38 ROSELAND 36 ROSELAND | Partially Verified Unverified - | 7/14/2010 |
| 25-16-422-037-0000 25-29-209-035-0000 25-29-209-046-0000 25-29-209-047-0000 25-16-215-014-0000 25-28-102-017-0000 25-28-110-031-0000 25-29-210-008-0000 25-19-222-006-0000 25-19-222-006-0000 25-19-222-006-0000 25-21-327-002-0000 25-21-327-002-0000 25-21-327-002-0000 25-21-327-002-0000 25-21-327-002-0000 25-21-410-035-0000 25-16-213-023-0000 25-16-213-023-0000 25-16-217-074-0000 25-16-217-074-0000 25-21-426-038-0000 25-21-427-019-0000 25-21-427-019-0000 25-21-427-019-0000 25-21-427-019-0000 25-16-412-040-0000 25-16-412-040-0000 25-16-412-040-0000 25-16-412-040-0000 25-16-412-040-0000 25-16-412-040-0000 25-16-412-040-0000 25-16-412-040-0000 25-16-412-040-0000 25-16-412-040-0000 25-16-412-040-0000 25-16-412-040-0000 25-16-412-040-0000 25-16-412-040-0000 25-16-412-040-0000 25-16-412-040-0000 25-16-412-040-0000 | 10948 S STATE ST 854 W 122ND ST 12126 S GREEN ST 12123 S PEORIA ST 10545 S PERRY AVE 11935 S UNION AVE 12022 S LOWE AVE 846 W 120TH ST 12121 S GREEN ST 10730 S PERRY AVE 11312 S HOMEWOOD AVE 11924 S UNION AVE 755 W 118TH ST 344 W 116TH ST 10565 S WENTWORTH AVE 11804 S PEORIA ST 808 W 119TH ST 10724 S EGGLESTON AVE 11626 S WENTWORTH AVE 11626 S WENTWORTH AVE 11528 S UNION AVE 125 W 119TH ST 11818 S PERRY AVE 244 W 111TH PL 10856 S WENTWORTH AVE 252 W 119TH ST 11818 S PERRY AVE 244 W 111TH PL 10856 S WENTWORTH AVE 20 W 109TH ST 309 W 109TH ST 309 W 109TH ST 309 W 109TH ST 45 W 109TH ST 45 W 109TH ST 45 W 109TH ST | Owned by City | RS-3 PMD 10 PMD 10 PMD 10 RS-3 RS-3 RS-3 RS-3 PMD 10 RS-3 RS-3 C1-1 RS-3 RS-3 C1-1 RS-2 RS-2 RS-2 RS-2 RS-2 RS-2 RS-2 RS-3 B1-1 RS-3 RS-3 RS-3 RS-3 RS-3 RS-3 RS-3 RS-3 | 34 ROSELAND 34 WEST PULLMAN 36 WEST PULLMAN 37 WEST PULLMAN 37 WEST PULLMAN 38 WEST PULLMAN 39 WEST PULLMAN 30 WEST PULLMAN 31 WEST PULLMAN 32 WEST PULLMAN 33 ROSELAND 34 ROSELAND | Partially Verified Unverified - Verified - Verified - Unverified - | 7/14/2010 |
| 25-16-422-037-0000 25-29-209-035-0000 25-29-209-046-0000 25-29-209-007-0000 25-16-215-014-0000 25-28-102-017-0000 25-28-110-031-0000 25-29-2016-0000 25-29-210-008-0000 25-19-222-006-0000 25-19-222-006-0000 25-28-101-028-0000 25-21-407-00000 25-21-407-00000 25-21-407-00000 25-21-407-00000 25-21-407-00000 25-21-407-00000 25-21-407-00000 25-21-407-00000 25-21-407-00000 25-21-411-029-00000 25-21-411-029-00000 25-21-411-029-00000 25-21-427-019-00000 25-21-427-019-00000 25-21-427-019-00000 25-21-427-019-00000 25-21-427-019-0000000000000000000000000000000000 | 10948 S STATE ST 854 W 122ND ST 12126 S GREEN ST 12123 S PEORIA ST 10545 S PERRY AVE 11935 S UNION AVE 12022 S LOWE AVE 846 W 120TH ST 10730 S PERRY AVE 11312 S HOMEWOOD AVE 11312 S HOMEWOOD AVE 11324 S PEORIA ST 808 W 119TH ST 10724 S EGGLESTON AVE 11626 S WENTWORTH AVE 152 W 119TH ST 11818 S PERRY AVE 214 W 111TH PL 10856 S WENTWORTH AVE 20 W 109TH ST 309 W 109TH ST 309 W 109TH ST 45 W 109TH PL 237 W 111TH PL 666 W 112TH ST 238 W 113TH ST | Owned by City | RS-3 PMD 10 PMD 10 PMD 10 RS-3 RS-3 PMD 10 PMD 10 RS-3 RS-3 PMD 10 RS-3 RS-3 RS-3 C1-1 RS-3 RS-3 RS-3 RS-3 RS-3 RS-3 RS-3 RS-3 | 34 ROSELAND 34 WEST PULLMAN 34 WEST PULLMAN 34 WEST PULLMAN 34 ROSELAND 35 WEST PULLMAN 36 WEST PULLMAN 36 WEST PULLMAN 37 WEST PULLMAN 36 WEST PULLMAN 37 WEST PULLMAN 38 WEST PULLMAN 39 WEST PULLMAN 30 WEST PULLMAN 30 WEST PULLMAN 31 WEST PULLMAN 30 WEST PULLMAN 31 WEST PULLMAN 32 WEST PULLMAN 34 WEST PULLMAN 36 WEST PULLMAN 37 WEST PULLMAN 38 WEST PULLMAN 39 WEST PULLMAN 30 WEST PULLMAN 30 WEST PULLMAN 31 WEST PULLMAN 32 WEST PULLMAN 33 WEST PULLMAN 34 WEST PULLMAN 36 WEST PULLMAN 37 WEST PULLMAN 38 WEST PULLMAN 39 WEST PULLMAN 30 WEST PULLMAN 30 WEST PULLMAN 31 WEST PULLMAN 32 WEST PULLMAN 33 WEST PULLMAN 34 WEST PULLMAN 35 WEST PULLMAN 36 WEST PULLMAN 37 WEST PULLMAN 37 WEST PULLMAN 38 WEST PULLMAN 39 WEST PULLMAN 30 WEST PULLMAN 30 WEST PULLMAN 31 WEST PULLMAN 32 WEST PULLMAN 33 WEST PULLMAN 34 WEST PULLMAN 35 WEST PULLMAN 36 WEST PULLMAN 37 WEST PULLMAN 37 WEST PULLMAN 38 WEST PULLMAN 39 WEST PULLMAN 30 WEST PULLMAN 30 WEST PULLMAN 31 WEST PULLMAN 32 WEST PULLMAN 33 WEST PULLMAN 34 WEST PULLMAN 35 WEST PULLMAN 36 WEST PULLMAN 37 WEST PULLMAN 37 WEST PULLMAN 38 WEST PULLMAN 39 WEST PULLMAN 30 WES | Partially Verified Unverified - Unverified - Unverified - Verified Unverified - | 7/14/2010 |
| 25-16-422-037-0000 25-29-209-035-0000 25-29-209-046-0000 25-29-209-007-0000 25-16-215-014-0000 25-28-102-017-0000 25-28-110-031-0000 25-28-110-031-0000 25-29-210-008-0000 25-19-2120-008-0000 25-19-2120-008-0000 25-21-327-002-0000 25-21-327-002-0000 25-21-327-002-0000 25-21-327-002-0000 25-21-327-002-0000 25-20-421-017-0000 25-20-421-039-0000 25-16-213-023-0000 25-16-217-074-0000 25-16-217-074-0000 25-16-217-074-0000 25-16-217-074-0000 25-16-310-31-0000 25-16-418-017-0000 25-16-415-017-0000 25-16-415-017-0000 25-16-415-017-0000 25-16-415-017-0000 25-16-415-017-0000 25-16-415-017-0000 25-16-415-017-0000 25-16-415-017-0000 25-16-415-017-0000 25-16-415-017-0000 25-16-415-017-0000 25-16-415-017-0000 25-16-31-017-0000 25-16-31-017-0000 25-16-31-017-0000 25-17-301-00000 25-17-301-00000 25-17-301-00000 | 10948 S STATE ST 854 W 122ND ST 12125 S GREEN ST 12123 S PEORIA ST 10545 S PERRY AVE 11935 S UNION AVE 12022 S LOWE AVE 846 W 120TH ST 12121 S GREEN ST 10730 S PERRY AVE 11312 S HOMEWOOD AVE 11924 S UNION AVE 755 W 118TH ST 344 W 116TH ST 10565 S WENTWORTH AVE 11804 S PEORIA ST 10229 S UNION AVE 216 W 107TH ST 10724 S EGGLESTON AVE 11626 S WENTWORTH AVE 1128 W 119TH ST 11818 S PERRY AVE 244 W 111TH PL 10856 S WENTWORTH AVE 120 W 109TH ST 309 W 111TH PL 66 W 111TH PL 66 W 111TH PL 66 W 111TH ST 288 W 113TH ST 10717 S GLENROY AVE | Owned by City | RS-3 PMD 10 PMD 10 PMD 10 RS-3 RS-3 RS-3 PMD 10 RS-3 RS-3 RS-3 C1-1 RS-3 RS-3 C1-1 RS-2 RS-3 RS-3 C1-1 RS-2 RS-3 RS-3 RS-3 RS-3 RS-3 RS-3 RS-3 RS-3 | 34 ROSELAND 34 WEST PULLMAN 34 WEST PULLMAN 34 WEST PULLMAN 34 ROSELAND 34 WEST PULLMAN 34 WEST PULLMAN 34 WEST PULLMAN 35 WEST PULLMAN 36 WEST PULLMAN 37 WEST PULLMAN 37 WEST PULLMAN 38 WEST PULLMAN 39 WEST PULLMAN 30 WEST PULLMAN 30 WEST PULLMAN 30 WEST PULLMAN 31 WEST PULLMAN 32 WEST PULLMAN 33 WEST PULLMAN 34 WEST PULLMAN 34 WEST PULLMAN 36 WEST PULLMAN 37 WEST PULLMAN 38 WEST PULLMAN 39 WEST PULLMAN 30 WEST PULLMAN 31 WEST PULLMAN 32 WEST PULLMAN 33 WEST PULLMAN 34 WEST PULLMAN 34 WEST PULLMAN 36 ROSELAND 37 WEST PULLMAN 38 ROSELAND 39 WEST PULLMAN 39 WEST PULLMAN 30 WEST PULLMAN 31 WEST PULLMAN 32 WEST PULLMAN 33 WEST PULLMAN 34 WEST PULLMAN 36 ROSELAND 37 WEST PULLMAN 37 WEST PULLMAN 38 WEST PULLMAN 39 WEST PULLMAN 30 WEST PULLMAN 31 WEST PULLMAN 32 WEST PULLMAN 33 WEST PULLMAN 34 WEST PULLMAN 35 WEST PULLMAN 36 WEST PULLMAN 37 WEST PULLMAN 38 WEST PULLMAN 39 WEST PULLMAN 30 WEST PULLMAN 30 WEST PULLMAN 31 WEST PULLMAN 32 WEST PULLMAN 33 WEST PULLMAN 34 WEST PULLMAN 35 WEST PULLMAN 36 WEST PULLMAN 37 WEST PULLMAN 37 WEST PULLMAN 38 WEST PULLMAN 39 WEST PULLMAN 30 WEST PULLMAN 30 WEST PULLMAN 31 WEST PULLMAN 32 WEST PULLMAN 33 WEST PULLMAN 34 WEST PULLMAN 35 WEST PULLMAN 36 WEST PULLMAN 37 WEST PULLMAN 37 WEST PULLMAN 38 WEST PULLMAN 39 WEST PULLMAN 30 WEST PULLMAN 30 WEST PULLMAN 30 WEST PULLMAN 31 WEST PULLMAN 32 WEST PULLMAN 34 WEST PULLMAN 35 WEST PULLMAN 36 WEST PULLMAN 37 WEST PULLMAN 37 WEST PULLMAN 38 WEST PULLMAN 39 WEST PULLMAN 30 WEST PULLMAN 30 WEST PULLMAN 30 WEST PULLMAN 30 WEST PULLMAN 31 WEST PULLMAN 31 WEST PULLMAN 32 WEST PULLMAN 33 WEST PULLMAN 34 WEST PULLMAN 35 WEST PULLMAN 36 WEST PULLMAN 37 WEST PULLMAN 37 WEST PULLMAN 38 WEST PULLMAN 38 WEST PULLMAN 39 WEST PULLMAN 30 WEST PULLMAN 31 | Partially Verified Unverified - | 7/14/2010 |
| 25-16-422-037-0000 25-29-209-035-0000 25-29-209-046-0000 25-29-209-047-0000 25-16-215-014-0000 25-28-102-017-0000 25-28-110-031-0000 25-29-210-008-0000 25-19-222-006-0000 25-19-222-006-0000 25-21-327-002-0000 25-21-327-002-0000 25-21-327-002-0000 25-21-327-002-0000 25-21-327-002-0000 25-21-327-002-0000 25-21-327-002-0000 25-21-327-002-0000 25-21-327-002-0000 25-21-327-002-0000 25-16-217-074-0000 25-21-426-038-0000 25-21-427-019-0000 25-21-427-019-0000 25-21-427-019-0000 25-21-427-019-0000 25-16-412-040-0000 25-16-412-040-0000 25-16-412-040-0000 25-16-412-012-0000 25-21-213-024-0000 25-21-213-024-00000 25-21-213-024-00000 25-21-21-3024-00000 25-21-213-024-00000 25-21-213-024-00000 25-21-213-024-00000 25-21-213-024-00000 25-21-213-024-00000 25-21-213-024-00000 25-21-213-008-00000 25-16-202-012-0000 | 10948 S STATE ST 854 W 122ND ST 12126 S GREEN ST 12123 S PEORIA ST 10545 S PERRY AVE 11935 S UNION AVE 12022 S LOWE AVE 846 W 120TH ST 12121 S GREEN ST 10730 S PERRY AVE 11312 S HOMEWOOD AVE 11924 S UNION AVE 755 W 118TH ST 344 W 116TH ST 10565 S WENTWORTH AVE 11804 S PEORIA ST 808 W 119TH ST 10724 S EGGLESTON AVE 11625 S UNION AVE 11626 S WENTWORTH AVE 11626 S WENTWORTH AVE 11818 S PERRY AVE 244 W 111TH PL 10856 S WENTWORTH AVE 122 W 109TH ST 109TH | Owned by City | RS-3 PMD 10 PMD 10 PMD 10 RS-3 RS-3 RS-3 RS-3 PMD 10 RS-3 RS-3 C1-1 RS-3 RS-3 C1-1 RS-3 RS-3 RS-3 C1-1 RS-3 RS-3 RS-3 RS-3 RS-3 RS-3 RS-3 RS-3 | 34 ROSELAND 34 WEST PULLMAN 34 WEST PULLMAN 34 WEST PULLMAN 36 ROSELAND 36 WEST PULLMAN 36 WEST PULLMAN 36 WEST PULLMAN 37 WEST PULLMAN 37 WEST PULLMAN 38 ROSELAND 39 WEST PULLMAN 39 WEST PULLMAN 30 WEST PULLMAN 30 WEST PULLMAN 30 WEST PULLMAN 31 WEST PULLMAN 32 WEST PULLMAN 33 WEST PULLMAN 34 WEST PULLMAN 34 WEST PULLMAN 34 WEST PULLMAN 36 WEST PULLMAN 37 WEST PULLMAN 38 WEST PULLMAN 39 WEST PULLMAN 30 WEST PULLMAN 30 WEST PULLMAN 31 WEST PULLMAN 32 WEST PULLMAN 33 WEST PULLMAN 34 WEST PULLMAN 36 WEST PULLMAN 37 WEST PULLMAN 38 ROSELAND 39 ROSELAND 30 ROSELAND 31 ROSELAND 32 ROSELAND 34 ROSELAND | Partially Verified Unverified - Verified - Verified - Unverified - | 7/14/2010 |
| 25-16-422-037-0000 25-29-209-035-0000 25-29-209-046-0000 25-29-209-007-0000 25-16-215-014-0000 25-28-102-017-0000 25-28-110-031-0000 25-29-210-008-0000 25-16-404-029-0000 25-19-222-006-0000 25-28-101-038-0000 25-21-400-035-0000 25-21-432-002-0000 25-21-432-002-0000 25-21-432-002-0000 25-21-432-002-0000 25-21-432-002-0000 25-21-432-002-0000 25-21-432-002-0000 25-21-432-003-0000 25-21-432-003-0000 25-21-431-032-0000 25-21-431-032-0000 25-21-431-032-0000 25-21-431-032-0000 25-21-431-032-0000 25-21-431-032-0000 25-21-431-032-0000 25-21-31-313-032-0000 25-21-31-313-032-0000 25-21-31-313-032-0000 25-21-31-303-00000 25-21-31-303-00000 25-21-31-303-000000 25-21-31-303-0000000 25-21-31-303-00000000000000000000000000000 | 10948 S STATE ST 854 W 122ND ST 12125 S GREEN ST 12123 S PEORIA ST 12123 S PEORIA ST 12123 S PEORIA ST 10545 S PERRY AVE 11935 S UNION AVE 12022 S LOWE AVE 846 W 120TH ST 12121 S GREEN ST 10730 S PERRY AVE 11924 S UNION AVE 755 W 118TH ST 344 W 116TH ST 10565 S WENTWORTH AVE 11804 S PEORIA ST 808 W 119TH ST 10229 S UNION AVE 216 W 107TH ST 10724 S EGGLESTON AVE 11626 S WENTWORTH AVE 11818 S PERRY AVE 244 W 111TH PL 10856 S WENTWORTH AVE 20 W 109TH ST 309 W 109TH ST 309 W 109TH ST 309 W 109TH ST 345 W 109TH PL 237 W 111TH PL 66 W 112TH ST 238 W 113TH ST 10717 S GLENROY AVE 121 W 103RD ST 140 W 103RD ST 140 W 103RD ST 140 W 103RD ST 140 W 103RD ST | Owned by City | RS-3 PMD 10 PMD 10 PMD 10 RS-3 RS-3 PMD 10 PMD 10 RS-3 RS-3 PMD 10 RS-3 RS-3 C1-1 RS-3 RS-3 C1-1 RS-2 RS-2 RS-2 RS-2 RS-2 RS-3 B1-1 RS-3 RS-3 RS-3 RS-3 RS-3 RS-3 RS-3 RS-3 | 34 ROSELAND 34 WEST PULLMAN 34 WEST PULLMAN 34 WEST PULLMAN 34 ROSELAND 36 WEST PULLMAN 36 WEST PULLMAN 36 WEST PULLMAN 37 WEST PULLMAN 36 WEST PULLMAN 37 WEST PULLMAN 38 WEST PULLMAN 39 WEST PULLMAN 30 WEST PULLMAN 30 WEST PULLMAN 31 WEST PULLMAN 32 WEST PULLMAN 33 WEST PULLMAN 34 WEST PULLMAN 34 WEST PULLMAN 36 WEST PULLMAN 37 WEST PULLMAN 38 WEST PULLMAN 39 WEST PULLMAN 30 WEST PULLMAN 30 WEST PULLMAN 31 WEST PULLMAN 32 WEST PULLMAN 33 WEST PULLMAN 34 WEST PULLMAN 34 WEST PULLMAN 35 WEST PULLMAN 36 WEST PULLMAN 37 WEST PULLMAN 38 WEST PULLMAN 39 WEST PULLMAN 30 WEST PULLMAN 31 WEST PULLMAN 32 WEST PULLMAN 33 WEST PULLMAN 34 WEST PULLMAN 36 WEST PULLMAN 37 WEST PULLMAN 37 WEST PULLMAN 38 WEST PULLMAN 39 WEST PULLMAN 30 WEST PULLMAN 30 WEST PULLMAN 31 WEST PULLMAN 32 WEST PULLMAN 33 WEST PULLMAN 34 WEST PULLMAN 36 WEST PULLMAN 37 WEST PULLMAN 37 WEST PULLMAN 38 WEST PULLMAN 39 WEST PULLMAN 30 WEST PULLMAN 30 WEST PULLMAN 31 WEST PULLMAN 32 WEST PULLMAN 33 WEST PULLMAN 34 WEST PULLMAN 35 WEST PULLMAN 36 WEST PULLMAN 37 WEST PULLMAN 37 WEST PULLMAN 38 WEST PULLMAN 39 WEST PULLMAN 30 WEST PULLMAN 30 WEST PULLMAN 31 WEST PULLMAN 32 WEST PULLMAN 33 WEST PULLMAN 34 WEST PULLMAN 35 WEST PULLMAN 36 WEST PULLMAN 37 WEST PULLMAN 37 WEST PULLMAN 38 WEST PULLMAN 39 WEST PULLMAN 30 WEST PULLMAN 30 WEST PULLMAN 30 WEST PULLMAN 30 WEST PULLMAN 31 WEST PULLMAN 31 WEST PULLMAN 32 WEST PULLMAN 33 WEST PULLMAN 34 WEST PULLMAN 35 WEST PULLMAN 36 WEST PULLMAN 37 WEST PULLMAN 37 WEST PULLMAN 38 WEST PULLMAN 38 WEST PULLMAN 39 WEST PULLMAN 30 WEST PULLMAN 31 WEST PULLMAN 31 WEST PULLMAN 32 WEST PULLMAN 34 WEST PULLMAN 35 WEST PULLMAN 36 WEST PULLMAN 37 WEST PULLMAN 37 WEST PULLMAN 38 WEST PULLMAN 38 WEST PULLMAN 39 WEST PULLMAN 30 WEST PULLMAN 30 WEST PULLMAN 30 WEST PULLMAN 31 WEST PULLMAN 36 WEST PULLMAN 37 WEST PULLMAN 37 WEST PULLMAN 38 WEST PULLMAN 38 WEST PULLMAN 39 WES | Partially Verified Unverified - | 7/14/2010 |
| 25-16-422-037-0000 25-29-209-035-0000 25-29-209-046-0000 25-29-209-007-0000 25-16-215-014-0000 25-28-102-017-0000 25-28-110-031-0000 25-28-110-031-0000 25-29-210-008-0000 25-18-10-028-0000 25-18-10-028-0000 25-28-101-028-0000 25-28-101-028-0000 25-21-327-002-0000 25-21-327-002-0000 25-21-327-002-0000 25-21-401-028-0000 25-21-401-028-0000 25-21-4017-0000 25-21-4017-0000 25-21-421-017-0000 25-21-421-017-0000 25-21-421-017-0000 25-21-421-017-0000 25-21-421-017-0000 25-21-421-017-0000 25-21-421-017-0000 25-21-421-017-0000 25-21-421-017-0000 25-21-21-021-0000 25-16-415-017-0000 25-16-415-017-0000 25-16-415-017-0000 25-16-415-017-0000 25-16-415-017-0000 25-16-415-017-0000 25-16-415-017-0000 25-16-415-017-0000 25-16-202-017-0000 25-16-202-017-0000 25-16-202-017-0000 25-16-202-017-0000 25-16-202-017-0000 25-16-202-017-0000 25-16-202-017-0000 25-16-202-017-0000 | 10948 S STATE ST 854 W 122ND ST 12125 S GREEN ST 12125 S PEORIA ST 12125 S PEORIA ST 10545 S PERRY AVE 11935 S UNION AVE 12022 S LOWE AVE 846 W 120TH ST 12121 S GREEN ST 10730 S PERRY AVE 11312 S HOMEWOOD AVE 11924 S UNION AVE 755 W 118TH ST 344 W 116TH ST 10565 S WENTWORTH AVE 11804 S PEORIA ST 10229 S UNION AVE 216 W 107TH ST 10724 S EGGLESTON AVE 11626 S WENTWORTH AVE 152 W 119TH ST 1318 S PERRY AVE 244 W 111TH PL 10856 S WENTWORTH AVE 25 W 119TH ST 309 W 109TH ST | Owned by City | RS-3 PMD 10 PMD 10 PMD 10 RS-3 RS-3 RS-3 PMD 10 RS-3 RS-3 RS-3 C1-1 RS-3 RS-3 C1-1 RS-2 RS-3 RS-3 C1-1 RS-2 RS-3 RS-3 RS-3 RS-3 RS-3 RS-3 RS-3 RS-3 | 34 ROSELAND 34 WEST PULLMAN 34 WEST PULLMAN 34 WEST PULLMAN 34 ROSELAND 34 WEST PULLMAN 34 MOSELAND 34 MOSELAND 35 WEST PULLMAN 36 WEST PULLMAN 37 WEST PULLMAN 38 WEST PULLMAN 39 WEST PULLMAN 30 WEST PULLMAN 30 WEST PULLMAN 31 WEST PULLMAN 32 WEST PULLMAN 34 WEST PULLMAN 34 WEST PULLMAN 36 WEST PULLMAN 37 WEST PULLMAN 38 WEST PULLMAN 39 WEST PULLMAN 30 WEST PULLMAN 30 WEST PULLMAN 31 WEST PULLMAN 32 WEST PULLMAN 33 ROSELAND 34 ROSELAND 35 ROSELAND 36 ROSELAND 37 ROSELAND 37 ROSELAND 38 ROSELAND 39 ROSELAND 39 ROSELAND 30 ROSELAND 31 ROSELAND 31 ROSELAND 32 ROSELAND 34 ROSELAND 34 ROSELAND 35 ROSELAND 36 ROSELAND 37 ROSELAND 37 ROSELAND 38 ROSELAND 39 ROSELAND 39 ROSELAND 30 ROSELAND 31 ROSELAND 31 ROSELAND 32 ROSELAND 34 ROSELAND 34 ROSELAND 35 ROSELAND 36 ROSELAND 37 ROSELAND 37 ROSELAND 38 ROSELAND 38 ROSELAND 39 ROSELAND 30 ROSELAND 31 ROSELAND 31 ROSELAND 32 ROSELAND 34 ROSELAND 34 ROSELAND | Partially Verified Unverified - Verified - Verified - Unverified - | 7/14/2010 |
| 25-16-422-037-0000 25-29-209-035-0000 25-29-209-046-0000 25-29-209-007-0000 25-16-215-014-0000 25-28-102-017-0000 25-28-110-031-0000 25-29-210-008-0000 25-16-404-029-0000 25-19-222-006-0000 25-28-101-038-0000 25-21-400-035-0000 25-21-432-002-0000 25-21-432-002-0000 25-21-432-002-0000 25-21-432-002-0000 25-21-432-002-0000 25-21-432-002-0000 25-21-432-002-0000 25-21-432-003-0000 25-21-432-003-0000 25-21-431-032-0000 25-21-431-032-0000 25-21-431-032-0000 25-21-431-032-0000 25-21-431-032-0000 25-21-431-032-0000 25-21-431-032-0000 25-21-31-313-032-0000 25-21-31-313-032-0000 25-21-31-313-032-0000 25-21-31-303-00000 25-21-31-303-00000 25-21-31-303-000000 25-21-31-303-0000000 25-21-31-303-00000000000000000000000000000 | 10948 S STATE ST 854 W 122ND ST 12125 S GREEN ST 12123 S PEORIA ST 12123 S PEORIA ST 12123 S PEORIA ST 10545 S PERRY AVE 11935 S UNION AVE 12022 S LOWE AVE 846 W 120TH ST 12121 S GREEN ST 10730 S PERRY AVE 11924 S UNION AVE 755 W 118TH ST 344 W 116TH ST 10565 S WENTWORTH AVE 11804 S PEORIA ST 808 W 119TH ST 10229 S UNION AVE 216 W 107TH ST 10724 S EGGLESTON AVE 11626 S WENTWORTH AVE 11818 S PERRY AVE 244 W 111TH PL 10856 S WENTWORTH AVE 20 W 109TH ST 309 W 109TH ST 309 W 109TH ST 309 W 109TH ST 345 W 109TH PL 237 W 111TH PL 66 W 112TH ST 238 W 113TH ST 10717 S GLENROY AVE 121 W 103RD ST 140 W 103RD ST 140 W 103RD ST 140 W 103RD ST 140 W 103RD ST | Owned by City | RS-3 PMD 10 PMD 10 PMD 10 RS-3 RS-3 RS-3 RS-3 PMD 10 RS-3 RS-3 C1-1 RS-3 RS-3 C1-1 RS-3 RS-3 RS-3 RS-3 RS-3 RS-3 RS-3 RS-3 | 34 ROSELAND 34 WEST PULLMAN 34 WEST PULLMAN 34 WEST PULLMAN 34 ROSELAND 36 WEST PULLMAN 36 WEST PULLMAN 36 WEST PULLMAN 37 WEST PULLMAN 36 WEST PULLMAN 37 WEST PULLMAN 38 WEST PULLMAN 39 WEST PULLMAN 30 WEST PULLMAN 30 WEST PULLMAN 31 WEST PULLMAN 32 WEST PULLMAN 33 WEST PULLMAN 34 WEST PULLMAN 34 WEST PULLMAN 36 WEST PULLMAN 37 WEST PULLMAN 38 WEST PULLMAN 39 WEST PULLMAN 30 WEST PULLMAN 30 WEST PULLMAN 31 WEST PULLMAN 32 WEST PULLMAN 33 WEST PULLMAN 34 WEST PULLMAN 34 WEST PULLMAN 35 WEST PULLMAN 36 WEST PULLMAN 37 WEST PULLMAN 38 WEST PULLMAN 39 WEST PULLMAN 30 WEST PULLMAN 31 WEST PULLMAN 32 WEST PULLMAN 33 WEST PULLMAN 34 WEST PULLMAN 36 WEST PULLMAN 37 WEST PULLMAN 37 WEST PULLMAN 38 WEST PULLMAN 39 WEST PULLMAN 30 WEST PULLMAN 30 WEST PULLMAN 31 WEST PULLMAN 32 WEST PULLMAN 33 WEST PULLMAN 34 WEST PULLMAN 36 WEST PULLMAN 37 WEST PULLMAN 37 WEST PULLMAN 38 WEST PULLMAN 39 WEST PULLMAN 30 WEST PULLMAN 30 WEST PULLMAN 31 WEST PULLMAN 32 WEST PULLMAN 33 WEST PULLMAN 34 WEST PULLMAN 35 WEST PULLMAN 36 WEST PULLMAN 37 WEST PULLMAN 37 WEST PULLMAN 38 WEST PULLMAN 39 WEST PULLMAN 30 WEST PULLMAN 30 WEST PULLMAN 31 WEST PULLMAN 32 WEST PULLMAN 33 WEST PULLMAN 34 WEST PULLMAN 35 WEST PULLMAN 36 WEST PULLMAN 37 WEST PULLMAN 37 WEST PULLMAN 38 WEST PULLMAN 39 WEST PULLMAN 30 WEST PULLMAN 30 WEST PULLMAN 30 WEST PULLMAN 30 WEST PULLMAN 31 WEST PULLMAN 31 WEST PULLMAN 32 WEST PULLMAN 33 WEST PULLMAN 34 WEST PULLMAN 35 WEST PULLMAN 36 WEST PULLMAN 37 WEST PULLMAN 37 WEST PULLMAN 38 WEST PULLMAN 38 WEST PULLMAN 39 WEST PULLMAN 30 WEST PULLMAN 31 WEST PULLMAN 31 WEST PULLMAN 32 WEST PULLMAN 34 WEST PULLMAN 35 WEST PULLMAN 36 WEST PULLMAN 37 WEST PULLMAN 37 WEST PULLMAN 38 WEST PULLMAN 38 WEST PULLMAN 39 WEST PULLMAN 30 WEST PULLMAN 30 WEST PULLMAN 30 WEST PULLMAN 31 WEST PULLMAN 36 WEST PULLMAN 37 WEST PULLMAN 37 WEST PULLMAN 38 WEST PULLMAN 38 WEST PULLMAN 39 WES | Partially Verified Unverified - | 7/14/2010 |
| 25-16-422-037-0000 25-29-209-035-0000 25-29-209-046-0000 25-29-209-007-0000 25-16-215-014-0000 25-28-102-017-0000 25-28-110-031-0000 25-28-110-031-0000 25-29-210-008-0000 25-18-10-028-0000 25-18-10-028-0000 25-28-101-028-0000 25-28-101-028-0000 25-21-327-002-0000 25-21-327-002-0000 25-21-327-002-0000 25-21-421-017-0000 25-20-421-017-0000 25-20-421-031-0000 25-16-217-074-0000 25-16-217-074-0000 25-21-421-038-0000 25-21-421-038-0000 25-21-421-038-0000 25-21-421-038-0000 25-21-411-029-0000 25-21-411-029-0000 25-21-21-021-0000 25-16-415-017-0000 25-16-415-017-0000 25-16-415-017-0000 25-16-415-017-0000 25-16-415-017-0000 25-16-415-017-0000 25-16-415-017-0000 25-16-415-017-0000 25-16-415-017-0000 25-16-202-018-0000 25-16-202-018-0000 25-16-202-018-0000 25-16-202-018-0000 25-16-202-018-0000 25-16-202-018-0000 25-16-202-018-0000 25-16-202-018-0000 25-16-202-018-0000 25-16-202-018-0000 | 10948 S STATE ST 854 W 122ND ST 12125 S GREEN ST 12125 S PEORIA ST 12125 S PEORIA ST 10545 S PERRY AVE 11935 S UNION AVE 12022 S LOWE AVE 846 W 120TH ST 12121 S GREEN ST 10730 S PERRY AVE 11312 S HOMEWOOD AVE 11924 S UNION AVE 755 W 118TH ST 344 W 116TH ST 10565 S WENTWORTH AVE 11804 S PEORIA ST 10229 S UNION AVE 216 W 107TH ST 10724 S EGGLESTON AVE 11626 S WENTWORTH AVE 152 W 119TH ST 1318 S PERRY AVE 244 W 111TH PL 10856 S WENTWORTH AVE 25 W 119TH ST 309 W 109TH ST | Owned by City | RS-3 PMD 10 PMD 10 PMD 10 RS-3 RS-3 RS-3 PMD 10 RS-3 RS-3 RS-3 C1-1 RS-3 RS-3 C1-1 RS-2 RS-3 RS-3 C1-1 RS-2 RS-3 RS-3 RS-3 RS-3 RS-3 RS-3 RS-3 RS-3 | 34 ROSELAND 34 WEST PULLMAN 34 WEST PULLMAN 34 WEST PULLMAN 34 ROSELAND 34 WEST PULLMAN 34 MOSELAND 34 MOSELAND 35 WEST PULLMAN 36 WEST PULLMAN 37 WEST PULLMAN 38 WEST PULLMAN 39 WEST PULLMAN 30 WEST PULLMAN 30 WEST PULLMAN 31 WEST PULLMAN 32 WEST PULLMAN 34 WEST PULLMAN 34 WEST PULLMAN 36 WEST PULLMAN 37 WEST PULLMAN 38 WEST PULLMAN 39 WEST PULLMAN 30 WEST PULLMAN 30 WEST PULLMAN 31 WEST PULLMAN 32 WEST PULLMAN 33 WEST PULLMAN 34 ROSELAND 35 ROSELAND 36 ROSELAND 37 ROSELAND 37 ROSELAND 38 ROSELAND 39 ROSELAND 31 ROSELAND 31 ROSELAND 31 ROSELAND 32 ROSELAND 33 ROSELAND 34 ROSELAND 35 ROSELAND 36 ROSELAND 37 ROSELAND 37 ROSELAND 38 ROSELAND 39 ROSELAND 39 ROSELAND 30 ROSELAND 31 ROSELAND 31 ROSELAND 32 ROSELAND 34 ROSELAND 34 ROSELAND 34 ROSELAND 35 ROSELAND 36 ROSELAND 37 ROSELAND 37 ROSELAND 38 ROSELAND 38 ROSELAND 39 ROSELAND 30 ROSELAND 31 ROSELAND 31 ROSELAND 32 ROSELAND 34 ROSELAND 34 ROSELAND | Partially Verified Unverified - Verified - Verified - Unverified - | 7/14/2010 |
| 25-16-422-037-0000 25-29-209-045-0000 25-29-209-046-0000 25-29-209-047-0000 25-16-215-014-0000 25-28-102-017-0000 25-28-110-031-0000 25-29-210-008-0000 25-19-222-006-0000 25-19-222-006-0000 25-19-222-006-0000 25-21-327-002-0000 25-21-327-002-0000 25-21-327-002-0000 25-21-327-002-0000 25-21-327-002-0000 25-16-213-023-0000 25-16-213-023-0000 25-16-211-023-0000 25-16-217-074-0000 25-16-217-074-0000 25-16-217-074-0000 25-16-412-040-0000 25-16-412-040-0000 25-16-412-040-0000 25-16-412-040-0000 25-16-412-040-0000 25-16-412-040-0000 25-16-412-040-0000 25-16-210-033-0000 25-16-210-033-0000 25-16-210-033-0000 25-16-210-033-0000 25-16-210-033-0000 25-16-210-033-0000 25-16-210-033-0000 25-16-210-033-0000 25-16-210-033-0000 25-16-210-033-0000 25-16-210-040-0000 25-16-202-044-0000 25-16-202-044-00000 25-16-202-044-00000 25-16-202-044-00000 25-16-202-044-00000 25-16-202-044-00000 25-16-202-044-00000 25-16-202-044-00000 25-16-202-044-00000 25-16-202-044-00000 | 10948 S STATE ST 854 W 122ND ST 12126 S GREEN ST 12123 S PEORIA ST 10545 S PERRY AVE 11935 S UNION AVE 12022 S LOWE AVE 846 W 120TH ST 12121 S GREEN ST 10730 S PERRY AVE 11312 S HOMEWOOD AVE 11924 S UNION AVE 755 W 118TH ST 344 W 116TH ST 10565 S WENTWORTH AVE 11804 S PEORIA ST 808 W 119TH ST 10724 S EGGLESTON AVE 11625 S UNION AVE 11626 S WENTWORTH AVE 11626 S WENTWORTH AVE 11818 S PERRY AVE 244 W 111TH PL 10856 S WENTWORTH AVE 152 W 119TH ST 11818 S PERRY AVE 244 W 111TH PL 10856 S WENTWORTH AVE 152 W 109TH ST 309 W 109TH ST 309 W 109TH ST 109TH ST 110TH ST 111TH PL 1066 W 112TH ST 238 W 113TH ST 10717 S GLENROY AVE 121 W 103RD ST 140 W 103RD PL 1210 W 119TH ST 1410 W 103RD PL 1210 W 119TH ST | Owned by City | RS-3 PMD 10 PMD 10 PMD 10 RS-3 RS-3 RS-3 RS-3 PMD 10 RS-3 RS-3 C1-1 RS-3 RS-3 C1-1 RS-3 RS-3 RS-3 RS-3 RS-3 RS-3 RS-3 RS-3 | 34 ROSELAND 34 WEST PULLMAN 36 WEST PULLMAN 37 WEST PULLMAN 37 WEST PULLMAN 38 WEST PULLMAN 39 WEST PULLMAN 30 WEST PULLMAN 30 WEST PULLMAN 31 WEST PULLMAN 32 WEST PULLMAN 33 ROSELAND 34 ROSELAND 34 ROSELAND 35 ROSELAND 36 ROSELAND 37 ROSELAND 37 ROSELAND 38 ROSELAND 39 ROSELAND 31 ROSELAND 31 ROSELAND 32 ROSELAND 34 ROSELAND 34 ROSELAND 34 ROSELAND 35 ROSELAND 36 ROSELAND 37 ROSELAND 38 ROSELAND 39 ROSELAND 31 ROSELAND 31 ROSELAND 32 ROSELAND 34 ROSELAND 34 ROSELAND 35 ROSELAND 36 ROSELAND 37 ROSELAND 38 ROSELAND 38 ROSELAND 39 ROSELAND 30 ROSELAND 31 ROSELAND 31 ROSELAND 32 ROSELAND 34 ROSELAND 34 ROSELAND 34 ROSELAND 34 ROSELAND 34 ROSELAND 36 ROSELAND 36 ROSELAND 37 ROSELAND 37 ROSELAND 38 ROSELAND | Partially Verified Unverified - | 7/14/2010 |
| 25-16-422-037-0000 25-29-209-035-0000 25-29-209-046-0000 25-29-209-007-0000 25-16-215-014-0000 25-28-102-017-0000 25-28-110-031-0000 25-29-210-008-0000 25-16-404-029-0000 25-16-404-029-0000 25-21-327-002-0000 25-21-327-002-0000 25-21-327-002-0000 25-21-327-002-0000 25-21-407-0000 25-21-407-0000 25-21-407-0000 25-21-407-0000 25-21-408-0000 25-21-408-0000 25-21-408-0000 25-21-411-029-0000 25-21-411-029-0000 25-21-426-038-0000 25-21-426-038-0000 25-21-411-029-0000 25-21-426-038-0000 25-21-426-038-0000 25-21-210-028-0000 25-21-210-028-0000 25-21-210-028-0000 25-21-210-028-0000 25-21-210-028-0000 25-21-210-028-0000 25-21-23-028-0000 25-21-23-028-0000 25-21-23-028-0000 25-21-23-028-0000 25-21-23-028-0000 25-21-23-028-0000 25-21-23-028-0000 25-21-23-028-0000 25-21-23-028-0000 25-20-328-447-0000 25-16-220-044-0000 25-16-220-044-0000 25-16-210-045-0000 25-16-210-045-00000 25-16-210-045-00000 25-16-210-045-00000 25-16-210-045-00000 25-16-210-045-00000 25-16-210-045-00000 25-16-210-045-00000 25-16-210-045-00000 25-16-210-045-00000 25-16-210-045-00000 25-16-210-045-00000 25-16-210-045-00000 25-16-210-045-00000 25-16-210-045-00000 25-16-210-045-00000 25-16-210-045-00000 25-16-210-045-00000 25-16-210-045-00000 | 10948 S STATE ST 854 W 122ND ST 12125 S GREEN ST 12123 S PEORIA ST 10545 S PERRY AVE 11935 S UNION AVE 12022 S LOWE AVE 846 W 120TH ST 12121 S GREEN ST 10730 S PERRY AVE 11312 S HOMEWOOD AVE 11312 S HOMEWOOD AVE 11312 S HOMEWOOD AVE 11314 S HOMEWOOD AVE 11324 S UNION AVE 755 W 118TH ST 344 W 116TH ST 10565 S WENTWORTH AVE 11804 S PEORIA ST 10229 S UNION AVE 216 W 107TH ST 10724 S EGGLESTON AVE 11626 S WENTWORTH AVE 152 W 119TH ST 11818 S PERRY AVE 244 W 111TH PL 10856 S WENTWORTH AVE 252 W 119TH ST 309 W 109TH ST 309 W 109TH ST 309 W 109TH ST 45 W 109TH PL 237 W 111TH PL 66 W 112TH ST 238 W 113TH ST 10717 S GLENROY AVE 121 W 103RD ST 140 W 103RD PL 1210 W 119TH ST 334 W 105TH ST 334 W 105TH ST 336 W 110TH PL | Owned by City | RS-3 PMD 10 PMD 10 PMD 10 RS-3 RS-3 RS-3 PMD 10 RS-3 RS-3 RS-3 C1-1 RS-3 RS-3 C1-1 RS-2 RS-3 RS-3 C1-1 RS-2 RS-3 RS-3 RS-3 RS-3 RS-3 RS-3 RS-3 RS-3 | 34 ROSELAND 34 WEST PULLMAN 34 WEST PULLMAN 34 WEST PULLMAN 34 ROSELAND 34 WEST PULLMAN 36 WEST PULLMAN 37 WEST PULLMAN 38 WEST PULLMAN 39 WEST PULLMAN 30 WEST PULLMAN 30 WEST PULLMAN 31 WEST PULLMAN 32 WEST PULLMAN 34 WEST PULLMAN 34 ROSELAND 35 ROSELAND 36 ROSELAND 37 ROSELAND 37 ROSELAND 38 ROSELAND 39 ROSELAND 39 ROSELAND 30 ROSELAND 31 ROSELAND 31 ROSELAND 32 ROSELAND 34 ROSELAND 34 ROSELAND 35 ROSELAND 36 ROSELAND 37 ROSELAND 37 ROSELAND 38 ROSELAND 39 ROSELAND 30 ROSELAND 31 ROSELAND 31 ROSELAND 32 ROSELAND 34 ROSELAND 34 ROSELAND 34 ROSELAND 34 ROSELAND 34 ROSELAND 35 ROSELAND 36 ROSELAND 36 ROSELAND 37 ROSELAND 37 ROSELAND 38 ROSELAND 38 ROSELAND 38 ROSELAND 38 ROSELAND 38 ROSELAND 38 ROSELAND | Partially Verified Unverified - | 7/14/2010 |
| 25-16-422-037-0000 25-29-209-045-0000 25-29-209-046-0000 25-29-209-047-0000 25-16-215-014-0000 25-28-102-017-0000 25-28-110-031-0000 25-29-200-016-0000 25-29-210-008-0000 25-19-222-006-0000 25-19-222-006-0000 25-21-327-002-0000 25-21-327-002-0000 25-21-327-002-0000 25-21-327-002-0000 25-20-421-017-0000 25-20-421-017-0000 25-16-213-023-0000 25-16-217-074-0000 25-16-217-074-0000 25-16-217-074-0000 25-16-412-040-0000 25-16-412-040-0000 25-16-412-040-0000 25-16-412-040-0000 25-16-412-040-0000 25-16-412-040-0000 25-16-412-040-0000 25-16-202-044-0000 25-16-202-044-0000 25-16-202-044-0000 25-16-202-044-0000 25-16-202-044-0000 25-16-202-044-0000 25-16-202-044-0000 25-16-202-044-0000 25-16-202-044-0000 25-16-202-044-0000 25-16-202-044-0000 25-16-202-044-0000 25-16-202-044-0000 25-16-202-044-0000 25-16-202-044-0000 25-16-202-044-0000 25-16-202-044-0000 25-16-202-044-0000 25-16-202-044-0000 25-16-202-044-0000 25-16-202-044-0000 25-16-202-044-0000 25-16-202-044-0000 25-16-202-044-0000 25-16-202-044-0000 25-16-202-044-0000 25-16-202-044-0000 25-16-202-044-0000 25-16-202-044-0000 25-16-202-044-0000 25-16-202-044-0000 25-16-202-044-0000 25-16-202-044-0000 25-16-202-044-0000 25-16-202-044-0000 25-16-202-044-0000 | 10948 S STATE ST 854 W 122ND ST 12126 S GREEN ST 12123 S PEORIA ST 10545 S PERRY AVE 11935 S UNION AVE 12022 S LOWE AVE 846 W 120TH ST 12712 S GREEN ST 10730 S PERRY AVE 11312 S HOMEWOOD AVE 11924 S UNION AVE 755 W 118TH ST 344 W 116TH ST 10565 S WENTWORTH AVE 11804 S PEORIA ST 808 W 119TH ST 10724 S EGGLESTON AVE 216 W 107TH ST 10724 S EGGLESTON AVE 11526 S WENTWORTH AVE 11818 S PERRY AVE 244 W 111TH PL 10856 S WENTWORTH AVE 122 W 119TH ST 11818 S PERRY AVE 244 W 111TH PL 10856 S WENTWORTH AVE 123 W 119TH ST 109TH ST 110TH SP 121 W 103RD ST 140 W 103RD PL 121 W 103RD ST 140 W 103RD PL 121 W 103RD ST 140 W 105TH ST 11008 S STATE ST 336 W 110TH PL 12139 S PEORIA ST | Owned by City - | RS-3 PMD 10 PMD 10 PMD 10 RS-3 RS-3 RS-3 RS-3 PMD 10 RS-3 RS-3 C1-1 RS-3 RS-3 RS-3 RS-3 RS-3 RS-3 RS-3 RS-3 | 34 ROSELAND 34 WEST PULLMAN 34 WEST PULLMAN 34 WEST PULLMAN 36 ROSELAND 36 WEST PULLMAN 36 WEST PULLMAN 36 WEST PULLMAN 37 WEST PULLMAN 37 WEST PULLMAN 38 WEST PULLMAN 39 WEST PULLMAN 30 WEST PULLMAN 30 WEST PULLMAN 30 WEST PULLMAN 31 WEST PULLMAN 32 WEST PULLMAN 33 WEST PULLMAN 34 WEST PULLMAN 34 WEST PULLMAN 34 WEST PULLMAN 36 WEST PULLMAN 37 WEST PULLMAN 38 WEST PULLMAN 39 WEST PULLMAN 30 WEST PULLMAN 30 WEST PULLMAN 31 WEST PULLMAN 32 WEST PULLMAN 33 WEST PULLMAN 34 WEST PULLMAN 34 WEST PULLMAN 36 ROSELAND 37 ROSELAND 38 ROSELAND 39 ROSELAND 31 ROSELAND 34 ROSELAND 34 ROSELAND 34 ROSELAND 34 ROSELAND 34 ROSELAND 36 ROSELAND 37 ROSELAND 38 ROSELAND 39 ROSELAND 31 WEST PULLMAN 31 ROSELAND 32 ROSELAND 33 ROSELAND 34 ROSELAND 34 ROSELAND 34 ROSELAND 34 ROSELAND 35 ROSELAND 36 ROSELAND 37 ROSELAND 38 ROSELAND 39 ROSELAND 30 ROSELAND 31 ROSELAND 31 ROSELAND 32 ROSELAND 34 ROSELAND 34 ROSELAND 34 ROSELAND 35 ROSELAND 36 ROSELAND 36 ROSELAND 37 ROSELAND 38 ROSELAND 38 ROSELAND 38 ROSELAND 39 ROSELAND 30 ROSELAND 31 ROSELAND 31 ROSELAND 32 ROSELAND 34 ROSELAND 34 ROSELAND 34 ROSELAND 34 ROSELAND 34 ROSELAND 36 ROSELAND 36 ROSELAND 36 ROSELAND 37 ROSELAND 38 ROSELAND | Partially Verified Unverified - | 7/14/2010 |
| 25-16-422-037-0000 25-29-209-035-0000 25-29-209-046-0000 25-29-209-007-0000 25-16-215-014-0000 25-28-110-031-0000 25-28-110-031-0000 25-29-210-008-0000 25-19-212-006-0000 25-19-212-006-0000 25-28-101-038-0000 25-28-101-038-0000 25-21-327-002-0000 25-21-327-002-0000 25-21-327-002-0000 25-21-327-002-0000 25-21-327-002-0000 25-21-327-002-0000 25-21-327-002-0000 25-21-327-002-0000 25-21-327-002-0000 25-21-327-002-0000 25-21-327-002-0000 25-21-327-002-0000 25-21-411-029-0000 25-21-421-012-0000 25-21-426-038-0000 25-21-427-019-0000 25-21-201-023-0000 25-16-415-017-00000 25-16-415-017-00000 25-16-415-017-00000 25-16-415-017-00000 25-16-415-017-00000 25-16-415-017-00000 25-16-415-017-00000 25-16-415-017-00000 25-16-415-017-00000 25-16-210-040-0000 25-16-210-040-0000 25-16-210-040-0000 25-16-210-040-0000 25-16-423-0024-00000 25-16-423-0024-00000 25-16-423-0024-00000 25-16-423-0024-00000 25-16-423-0024-00000 25-16-423-0024-00000 25-16-423-0024-00000 25-29-29-09-001-00000 | 10948 S STATE ST 854 W 122ND ST 12125 S GREEN ST 12123 S PEORIA ST 10545 S PERRY AVE 11935 S UNION AVE 12022 S LOWE AVE 846 W 120TH ST 12121 S GREEN ST 10730 S PERRY AVE 11924 S UNION AVE 11924 S UNION AVE 11924 S UNION AVE 11924 S UNION AVE 152 S UNION AVE 1530 S WENTWORTH AVE 11804 S PEORIA ST 10730 S WENTWORTH AVE 11804 S PEORIA ST 10724 S EGGLESTON AVE 11626 S WENTWORTH AVE 11526 S WENTWORTH AVE 11526 S WENTWORTH AVE 11526 S WENTWORTH AVE 11526 S WENTWORTH AVE 1152 W 119TH ST 11818 S PERRY AVE 244 W 111TH PL 10856 S WENTWORTH AVE 252 W 119TH ST 10856 S WENTWORTH AVE 244 W 111TH PL 10856 S WENTWORTH AVE 124 W 111TH PL 10856 S WENTWORTH AVE 125 W 119TH ST 1098 S OF STATE ST 1098 W 109TH ST 1098 W 109TH ST 1098 S OF STATE ST 1008 W 119TH ST 10717 S GLENROY AVE 121 W 103RD ST 140 W 103RD PL 1210 W 119TH ST 1334 W 105TH ST 11008 S STATE ST 1336 W 110TH PL 12139 S PEORIA ST | Owned by City | RS-3 PMD 10 PMD 10 PMD 10 RS-3 RS-3 RS-3 PMD 10 RS-3 RS-3 RS-3 RS-3 C1-1 RS-3 RS-3 RS-3 RS-3 RS-3 RS-3 RS-3 RS-3 | 34 ROSELAND 34 WEST PULLMAN 34 WEST PULLMAN 34 WEST PULLMAN 34 NEST PULLMAN 34 NEST PULLMAN 34 WEST PULLMAN 34 WEST PULLMAN 35 WEST PULLMAN 36 WEST PULLMAN 36 WEST PULLMAN 37 WEST PULLMAN 37 WEST PULLMAN 38 WEST PULLMAN 39 WEST PULLMAN 30 WEST PULLMAN 30 WEST PULLMAN 30 WEST PULLMAN 31 WEST PULLMAN 32 WEST PULLMAN 33 WEST PULLMAN 34 WEST PULLMAN 36 WEST PULLMAN 37 WEST PULLMAN 38 WEST PULLMAN 39 WEST PULLMAN 30 WEST PULLMAN 30 WEST PULLMAN 31 WEST PULLMAN 31 WEST PULLMAN 32 WEST PULLMAN 33 WEST PULLMAN 34 WEST PULLMAN 36 WEST PULLMAN 37 WEST PULLMAN 38 WEST PULLMAN 39 WEST PULLMAN 39 WEST PULLMAN 30 WEST PULLMAN 31 WEST PULLMAN 32 WEST PULLMAN 34 WEST PULLMAN 35 WEST PULLMAN 36 WEST PULLMAN 37 WEST PULLMAN 37 WEST PULLMAN 38 WEST PULLMAN 39 WEST PULLMAN 30 WEST PULLMAN 30 WEST PULLMAN 31 WEST PULLMAN 32 WEST PULLMAN 33 WEST PULLMAN 34 WEST PULLMAN 36 WEST PULLMAN 37 WEST PULLMAN 37 WEST PULLMAN 38 WEST PULLMAN 39 WEST PULLMAN 30 WEST PULLMAN | Partially Verified Unverified - | 7/14/2010 |
| 25-16-422-037-0000 25-29-209-035-0000 25-29-209-046-0000 25-29-209-007-0000 25-16-215-014-0000 25-28-110-031-0000 25-28-110-031-0000 25-29-210-008-0000 25-16-404-029-0000 25-18-10-028-0000 25-21-210-028-0000 25-21-327-002-0000 25-21-327-002-0000 25-21-327-002-0000 25-21-327-002-0000 25-21-401-028-0000 25-21-401-028-0000 25-21-401-00000 25-21-401-00000 25-21-401-00000 25-21-411-029-0000 25-21-411-029-0000 25-21-426-038-0000 25-21-426-038-0000 25-21-426-038-0000 25-21-426-038-0000 25-21-426-038-0000 25-21-210-028-0000 25-21-210-028-0000 25-21-210-028-0000 25-21-210-028-0000 25-21-210-028-0000 25-21-220-028-0000 25-21-230-028-0000 25-21-230-028-0000 25-21-230-028-0000 25-21-230-028-0000 25-21-230-028-0000 25-21-230-028-0000 25-21-230-028-0000 25-21-238-447-0000 25-20-328-447-0000 25-16-220-048-0000 25-16-220-048-0000 25-16-220-048-0000 25-16-220-048-0000 25-16-220-048-0000 25-16-220-048-0000 25-16-220-048-0000 25-16-220-048-0000 25-16-220-048-0000 25-16-220-048-0000 25-16-220-048-0000 25-16-220-048-0000 25-16-220-048-0000 25-16-220-048-0000 25-16-220-048-0000 25-16-220-048-0000 25-16-220-048-0000 25-16-220-048-0000 25-16-220-048-0000 25-16-220-048-0000 25-16-220-048-0000 25-16-220-048-0000 25-16-220-048-0000 25-16-220-048-0000 25-16-220-048-0000 25-16-220-048-0000 25-16-220-048-0000 25-16-220-048-0000 25-16-220-048-0000 25-16-220-048-0000 25-16-220-048-0000 25-16-220-048-0000 25-16-220-048-0000 25-16-220-048-0000 25-16-220-048-0000 25-16-220-048-0000 25-16-220-048-0000 25-16-220-048-0000 25-16-220-048-0000 25-16-220-048-0000 25-16-220-048-0000 25-16-220-048-0000 25-16-220-048-0000 25-16-220-048-0000 25-16-220-048-0000 25-16-220-048-0000 | 10948 S STATE ST 854 W 122ND ST 12125 S GREEN ST 12123 S PEORIA ST 10545 S PERRY AVE 11935 S UNION AVE 12022 S LOWE AVE 846 W 120TH ST 10730 S PERRY AVE 11312 S HOMEWOOD AVE 11312 S HOMEWOOD AVE 11312 S HOMEWOOD AVE 11314 S HOMEWOOD AVE 11324 S UNION AVE 755 W 118TH ST 344 W 116TH ST 10565 S WENTWORTH AVE 11804 S PEORIA ST 10229 S UNION AVE 216 W 107TH ST 10724 S EGGLESTON AVE 11626 S WENTWORTH AVE 152 W 119TH ST 11818 S PERRY AVE 244 W 111TH PL 10856 S WENTWORTH AVE 252 W 119TH ST 309 W 109TH ST 309 W 109TH ST 45 W 109TH PL 213 W 111TH PL 66 W 112TH ST 238 W 113TH ST 10717 S GLENROY AVE 121 W 103RD ST 140 W 103RD PL 121 W 103RD ST 140 W 103RD PL 121 W 119TH ST 1334 W 105TH ST 1336 W 110TH PL 12139 S PEORIA ST 12017 S IOWE AVE | Owned by City | RS-3 PMD 10 PMD 10 PMD 10 RS-3 RS-3 RS-3 PMD 10 RS-3 RS-3 RS-3 C1-1 RS-3 RS-3 C1-1 RS-2 RS-3 RS-3 C1-1 RS-2 RS-3 RS-3 RS-3 RS-3 RS-3 RS-3 RS-3 RS-3 | 34 ROSELAND 34 WEST PULLMAN 35 WEST PULLMAN 36 WEST PULLMAN 37 WEST PULLMAN 38 WEST PULLMAN 39 WEST PULLMAN 39 WEST PULLMAN 30 WEST PULLMAN 30 WEST PULLMAN 31 WEST PULLMAN 32 WEST PULLMAN 33 WEST PULLMAN 34 WEST PULLMAN 34 WEST PULLMAN 36 WEST PULLMAN 37 WEST PULLMAN 38 WEST PULLMAN 39 WEST PULLMAN 30 WEST PULLMAN 31 WEST PULLMAN 32 WEST PULLMAN 33 WEST PULLMAN 34 WEST PULLMAN 34 WEST PULLMAN 35 WEST PULLMAN 36 WEST PULLMAN 37 WEST PULLMAN 38 ROSELAND 39 WEST PULLMAN 39 WEST PULLMAN 30 WEST PULLMAN 31 WEST PULLMAN 32 WEST PULLMAN 33 WEST PULLMAN 34 WEST PULLMAN 35 WEST PULLMAN 36 WEST PULLMAN 37 WEST PULLMAN 38 WEST PULLMAN 39 WEST PULLMAN 39 WEST PULLMAN 30 WEST PULLMAN 30 WEST PULLMAN 31 WEST PULLMAN 32 WEST PULLMAN 33 WEST PULLMAN 34 WEST PULLMAN 34 WEST PULLMAN 35 WEST PULLMAN 36 WEST PULLMAN 36 WEST PULLMAN 37 WEST PULLMAN 38 WEST PULLMAN 38 WEST PULLMAN 38 WEST PULLMAN 38 WEST PULLMAN | Partially Verified Unverified - | 7/14/2010 |
| 25-16-422-037-0000 25-29-209-046-0000 25-29-209-046-0000 25-29-209-007-0000 25-16-215-014-0000 25-28-102-017-0000 25-28-110-031-0000 25-29-200-016-0000 25-29-210-008-0000 25-19-222-006-0000 25-19-222-006-0000 25-21-327-002-0000 25-21-327-002-0000 25-21-327-002-0000 25-21-327-002-0000 25-21-327-002-0000 25-16-213-023-0000 25-16-213-023-0000 25-16-217-074-0000 25-16-217-074-0000 25-16-217-074-0000 25-16-412-040-0000 25-16-412-040-0000 25-16-412-040-0000 25-16-412-040-0000 25-16-412-040-0000 25-16-412-040-0000 25-16-202-044-0000 25-16-202-044-0000 25-16-202-044-0000 25-16-202-044-0000 25-16-202-044-0000 25-16-202-044-0000 25-16-202-044-0000 25-16-202-044-0000 25-16-202-044-0000 25-16-202-044-0000 25-16-202-044-0000 25-16-202-044-0000 25-16-202-044-0000 25-16-202-044-0000 25-16-202-044-0000 25-16-202-044-0000 25-16-202-044-0000 25-16-202-044-0000 25-16-202-044-0000 25-16-202-044-0000 25-16-202-044-0000 25-16-202-044-0000 25-16-202-044-0000 25-16-202-044-0000 25-16-202-044-0000 25-16-202-044-0000 25-16-202-044-0000 25-16-202-044-0000 25-16-202-044-0000 25-16-202-044-0000 25-16-202-044-0000 25-16-202-044-0000 25-16-202-044-0000 25-16-202-044-0000 25-16-202-044-0000 25-16-202-044-0000 25-16-202-044-0000 | 10948 S STATE ST 854 W 122ND ST 12126 S GREEN ST 12123 S PEORIA ST 10545 S PERRY AVE 11935 S UNION AVE 12022 S LOWE AVE 846 W 120TH ST 12712 S GREEN ST 10730 S PERRY AVE 11312 S HOMEWOOD AVE 11924 S UNION AVE 755 W 118TH ST 344 W 116TH ST 10565 S WENTWORTH AVE 11804 S PEORIA ST 808 W 119TH ST 10724 S EGGLESTON AVE 216 W 107TH ST 10724 S EGGLESTON AVE 11526 S WENTWORTH AVE 11818 S PERRY AVE 244 W 111TH PL 10856 S WENTWORTH AVE 122 W 119TH ST 11818 S PERRY AVE 244 W 111TH PL 10856 S WENTWORTH AVE 123 W 119TH ST 109TH ST 138 W 109TH PL 237 W 111TH PL 66 W 112TH ST 238 W 113TH ST 10717 S GLENROY AVE 121 W 103RD ST 140 W 103RD PL 1210 W 119TH ST 1334 W 105TH ST 11008 S STATE ST 336 W 110TH PL 12139 S PEORIA ST 12101 S LOWE AVE 439 W 111TH ST | Owned by City - | RS-3 PMD 10 PMD 10 PMD 10 RS-3 RS-3 RS-3 RS-3 PMD 10 PMD 10 RS-3 RS-3 RS-3 C1-1 RS-3 RS-3 RS-3 RS-3 RS-3 RS-3 RS-3 RS-3 | 34 ROSELAND 34 WEST PULLMAN 34 WEST PULLMAN 34 WEST PULLMAN 36 ROSELAND 36 WEST PULLMAN 36 WEST PULLMAN 37 WEST PULLMAN 38 WEST PULLMAN 39 WEST PULLMAN 30 WEST PULLMAN 30 WEST PULLMAN 31 WEST PULLMAN 32 WEST PULLMAN 33 WEST PULLMAN 34 WEST PULLMAN 36 WEST PULLMAN 37 WEST PULLMAN 38 WEST PULLMAN 39 WEST PULLMAN 30 WEST PULLMAN 30 WEST PULLMAN 31 WEST PULLMAN 32 WEST PULLMAN 33 WEST PULLMAN 34 WEST PULLMAN 34 WEST PULLMAN 36 ROSELAND 37 ROSELAND 38 ROSELAND 39 ROSELAND 31 ROSELAND 34 ROSELAND 34 ROSELAND 35 ROSELAND 36 ROSELAND 37 ROSELAND 38 ROSELAND 39 ROSELAND 31 ROSELAND 31 ROSELAND 32 ROSELAND 33 ROSELAND 34 ROSELAND 34 ROSELAND 35 ROSELAND 36 ROSELAND 37 ROSELAND 38 ROSELAND 39 ROSELAND 31 ROSELAND 31 ROSELAND 32 ROSELAND 33 ROSELAND 34 ROSELAND 34 ROSELAND 35 ROSELAND 36 ROSELAND 37 ROSELAND 38 ROSELAND 39 ROSELAND 30 WEST PULLMAN 30 WEST PULLMAN 31 WEST PULLMAN 31 WEST PULLMAN 32 WEST PULLMAN 34 WEST PULLMAN 34 WEST PULLMAN 35 ROSELAND | Partially Verified Unverified - | 7/14/2010 |
| 25-16-422-037-0000 25-29-209-035-0000 25-29-209-046-0000 25-29-209-007-0000 25-16-215-014-0000 25-28-102-017-0000 25-28-110-031-0000 25-29-210-008-0000 25-19-212-006-0000 25-19-212-006-0000 25-28-101-038-0000 25-28-101-038-0000 25-21-327-002-0000 25-21-327-002-0000 25-21-327-002-0000 25-21-327-002-0000 25-21-327-002-0000 25-21-327-002-0000 25-21-327-002-0000 25-21-327-002-0000 25-21-327-002-0000 25-21-327-002-0000 25-21-327-002-0000 25-21-411-029-0000 25-21-411-029-0000 25-21-426-038-0000 25-21-427-019-0000 25-21-428-038-0000 25-21-428-038-0000 25-21-2101-023-0000 25-21-2101-023-0000 25-21-2101-023-0000 25-21-2101-023-0000 25-21-2101-023-0000 25-21-2101-023-0000 25-21-2101-023-0000 25-21-2101-023-0000 25-21-2101-023-0000 25-21-2101-023-0000 25-21-2101-023-0000 25-21-2101-023-0000 25-21-2101-023-0000 25-21-2104-0000 25-21-2104-0000 25-21-2104-0000 25-21-2104-0000 25-21-2104-0000 25-21-2104-0000 25-21-2104-0000 25-21-2104-0000 25-21-2104-0000 25-21-2104-0000 25-21-2106-007-0000 25-21-2106-007-0000 25-21-116-007-0000 25-21-116-007-0000 25-21-116-007-0000 25-21-116-007-0000 | 10948 S STATE ST 854 W 122ND ST 12125 S GREEN ST 12123 S PEORIA ST 10545 S PERRY AVE 11935 S UNION AVE 12022 S LOWE AVE 846 W 120TH ST 12121 S GREEN ST 10730 S PERRY AVE 11924 S UNION AVE 11924 S UNION AVE 11924 S UNION AVE 755 W 118TH ST 344 W 116TH ST 10565 S WENTWORTH AVE 11804 S PEORIA ST 10229 S UNION AVE 216 W 107TH ST 10229 S UNION AVE 216 W 107TH ST 10236 S WENTWORTH AVE 11526 S WENTWORTH AVE 11520 S UNION AVE 214 W 119TH ST 11818 S PERRY AVE 244 W 111TH PL 10856 S WENTWORTH AVE 25 W 119TH ST 10856 S WENTWORTH AVE 244 W 111TH PL 10856 S WENTWORTH AVE 25 W 119TH ST 10856 S WENTWORTH AVE 20 W 109TH ST 309 W 111TH ST | Owned by City | RS-3 PMD 10 PMD 10 PMD 10 RS-3 RS-3 RS-3 PMD 10 RS-3 RS-3 RS-3 RS-3 C1-1 RS-3 RS-3 RS-3 C1-1 RS-2 RS-2 RS-3 RS-3 RS-3 RS-3 RS-3 RS-3 RS-3 RS-3 | 34 ROSELAND 34 WEST PULLMAN 34 WEST PULLMAN 34 WEST PULLMAN 34 NEST PULLMAN 34 WEST PULLMAN 34 WEST PULLMAN 34 WEST PULLMAN 35 WEST PULLMAN 36 WEST PULLMAN 36 WEST PULLMAN 37 WEST PULLMAN 37 WEST PULLMAN 38 WEST PULLMAN 39 WEST PULLMAN 30 WEST PULLMAN 30 WEST PULLMAN 30 WEST PULLMAN 31 WEST PULLMAN 32 WEST PULLMAN 33 WEST PULLMAN 34 WEST PULLMAN 34 WEST PULLMAN 36 WEST PULLMAN 37 WEST PULLMAN 38 WEST PULLMAN 39 WEST PULLMAN 30 WEST PULLMAN 31 WEST PULLMAN 31 WEST PULLMAN 32 WEST PULLMAN 33 WEST PULLMAN 34 WEST PULLMAN 36 WEST PULLMAN 37 WEST PULLMAN 38 WEST PULLMAN 39 WEST PULLMAN 39 WEST PULLMAN 30 WEST PULLMAN 31 WEST PULLMAN 32 WEST PULLMAN 33 WEST PULLMAN 34 WEST PULLMAN 34 WEST PULLMAN 35 WEST PULLMAN 36 WEST PULLMAN 37 WEST PULLMAN 38 WEST PULLMAN 39 WEST PULLMAN 39 WEST PULLMAN 30 WEST PULLMAN 30 WEST PULLMAN 31 WEST PULLMAN 32 WEST PULLMAN 33 WEST PULLMAN 34 WEST PULLMAN 34 WEST PULLMAN 35 WEST PULLMAN 36 WEST PULLMAN 37 WEST PULLMAN 38 WEST PULLMAN 39 WEST PULLMAN 30 WEST PULLMAN 30 WEST PULLMAN 31 WEST PULLMAN 32 WEST PULLMAN 34 WEST PULLMAN 34 WEST PULLMAN 35 WEST PULLMAN 36 WEST PULLMAN 36 WEST PULLMAN 37 WEST PULLMAN 38 WEST PULLMAN 39 WEST PULLMAN 30 WEST PULLMAN 30 WEST PULLMAN 31 WEST PULLMAN 31 WEST PULLMAN 32 WEST PULLMAN 33 WEST PULLMAN 34 WEST PULLMAN 36 WEST PULLMAN 37 WEST PULLMAN 38 WEST PULLMAN 39 WEST PULLMAN 30 WEST PULLMAN 30 WEST PULLMAN 31 WEST PULLMAN 31 WEST PULLMAN 32 WEST PULLMAN 34 WEST PULLMAN 34 WEST PULLMAN 35 WEST PULLMAN 36 WEST PULLMAN 37 WEST PULLMAN 37 WEST PULLMAN 38 WEST PULLMAN 39 WEST PULLMAN 30 WEST PULLMAN 30 WEST PULLMAN 31 WEST PULLMAN 31 WEST PULLMAN 31 WEST PULLMAN 32 WEST PULLMAN 34 WEST PULLMAN | Partially Verified Unverified - | 7/14/2010 |
| 25-16-422-037-0000 25-29-209-045-0000 25-29-209-046-0000 25-29-209-007-0000 25-16-215-014-0000 25-28-110-031-0000 25-28-110-031-0000 25-29-210-008-0000 25-16-404-029-0000 25-16-404-029-0000 25-21-327-002-0000 25-21-327-002-0000 25-21-327-002-0000 25-21-327-002-0000 25-21-327-002-0000 25-21-327-002-0000 25-21-327-002-0000 25-21-327-002-0000 25-21-3023-0000 25-21-3023-0000 25-21-410-035-0000 25-21-410-030-0000 25-21-426-038-0000 25-21-426-038-0000 25-21-426-038-0000 25-21-426-038-0000 25-21-426-038-0000 25-21-217-028-0000 25-21-218-028-0000 25-21-218-028-0000 25-16-412-040-00000 25-16-412-040-00000 25-16-412-040-00000 25-16-202-044-00000 25-16-202-044-00000 25-16-202-044-00000 25-16-202-044-00000 25-16-202-044-00000 25-16-202-044-00000 25-16-202-044-00000 25-16-202-044-00000 25-16-202-044-00000 25-16-202-044-00000 25-16-202-044-00000 25-16-202-044-00000 25-16-202-044-00000 25-16-202-044-00000 25-16-202-044-00000 25-16-202-044-00000 25-16-202-044-00000 25-16-210-045-00000 25-16-210-045-00000 25-16-210-045-00000 25-16-210-045-00000 25-16-210-045-00000 25-16-210-045-00000 25-16-210-045-00000 25-16-210-045-00000 25-16-210-045-00000 25-16-210-045-00000 25-16-210-045-00000 25-16-210-045-00000 25-16-210-045-00000 25-16-210-045-00000 25-16-210-045-00000 25-16-210-045-00000 25-16-210-045-00000 25-16-210-045-00000 25-16-210-045-00000 25-16-210-045-00000 25-16-210-045-00000 25-16-210-045-00000 25-16-210-045-00000 25-16-210-045-00000 25-16-210-045-00000 25-16-210-045-00000 25-16-210-045-00000 25-16-210-045-00000 25-16-210-045-00000 25-16-210-045-00000 25-16-210-045-00000 25-16-210-045-00000 25-16-210-045-00000 25-16-210-045-00000 25-16-210-045-00000 25-16-210-045-00000 25-16-210-045-00000 25-16-210-045-00000 25-16-210-045-00000 25-16-210-045-00000 25-16-210-045-00000 25-16-220-045-00000 25-16-220-045-00000 25-16-220-045-00000 25-16-220000000000000000000000000000000000 | 10948 S STATE ST 854 W 122ND ST 12156 S GREEN ST 12123 S PEORIA ST 10545 S PERRY AVE 11935 S UNION AVE 12022 S LOWE AVE 846 W 120TH ST 10730 S PERRY AVE 11312 S HOMEWOOD AVE 11924 S UNION AVE 755 W 118TH ST 144 W 116TH ST 10565 S WENTWORTH AVE 11804 S PEORIA ST 1029 S UNION AVE 216 W 107TH ST 10724 S EGGLESTON AVE 11626 S WENTWORTH AVE 11818 S PERRY AVE 244 W 111TH PL 10856 S WENTWORTH AVE 152 W 119TH ST 1029 S UNION AVE 252 W 119TH ST 10724 S EGGLESTON AVE 1626 S WENTWORTH AVE 152 W 119TH ST 10818 S PERRY AVE 244 W 111TH PL 10856 S WENTWORTH AVE 20 W 109TH ST 309 W 109TH ST 309 W 109TH ST 10717 S GLENROY AVE 121 W 103RD PL 121 W 113TH ST 134 W 103TH ST 134 W 103TH ST 134 W 103TH ST 134 W 103TH ST 135 W 110TH PL 12139 S PEORIA ST 136 W 110TH PL 12139 S PEORIA ST 12017 S LOWE AVE 439 W 111TH ST 140 W 107TH PL 12139 S PEORIA ST 12017 S LOWE AVE 439 W 111TH ST 140 W 107TH PL 19961 S CHARLES ST | Owned by City | RS-3 PMD 10 PMD 10 PMD 10 RS-3 RS-3 RS-3 PMD 10 RS-3 RS-3 RS-3 C1-1 RS-3 RS-3 C1-1 RS-2 RS-2 RS-2 RS-2 RS-2 RS-3 B1-1 RS-3 RS-3 RS-3 RS-3 RS-3 RS-3 RS-3 RS-3 | 34 ROSELAND 34 WEST PULLMAN 35 WEST PULLMAN 36 WEST PULLMAN 37 WEST PULLMAN 37 WEST PULLMAN 38 WEST PULLMAN 39 WEST PULLMAN 30 WEST PULLMAN 30 WEST PULLMAN 31 WEST PULLMAN 32 WEST PULLMAN 33 WEST PULLMAN 34 WEST PULLMAN 34 WEST PULLMAN 36 WEST PULLMAN 37 WEST PULLMAN 38 WEST PULLMAN 39 WEST PULLMAN 30 WEST PULLMAN 31 WEST PULLMAN 32 WEST PULLMAN 33 WEST PULLMAN 34 WEST PULLMAN 34 WEST PULLMAN 35 WEST PULLMAN 36 WEST PULLMAN 37 WEST PULLMAN 38 ROSELAND 39 ROSELAND 30 ROSELAND 31 ROSELAND 32 ROSELAND 34 ROSELAND 34 ROSELAND 34 ROSELAND 35 ROSELAND 36 ROSELAND 37 WEST PULLMAN 37 WEST PULLMAN 38 ROSELAND 39 WEST PULLMAN 39 WEST PULLMAN 30 WEST PULLMAN 30 WEST PULLMAN 31 WEST PULLMAN 32 WEST PULLMAN 33 ROSELAND 34 WEST PULLMAN 34 WEST PULLMAN 35 ROSELAND 36 ROSELAND 37 WEST PULLMAN 38 ROSELAND 39 WEST PULLMAN 39 WEST PULLMAN 30 WEST PULLMAN 30 WEST PULLMAN 31 WEST PULLMAN 32 WEST PULLMAN 33 WEST PULLMAN 34 WEST PULLMAN 35 ROSELAND 36 ROSELAND 37 WEST PULLMAN 37 ROSELAND 38 ROSELAND 39 ROSELAND 30 ROSELAND 30 ROSELAND 31 ROSELAND 31 ROSELAND 32 ROSELAND 33 ROSELAND 34 ROSELAND 34 ROSELAND | Partially Verified Unverified - | 7/14/2010 |
| 25-16-422-037-0000 25-29-209-035-0000 25-29-209-046-0000 25-29-209-007-0000 25-16-215-014-0000 25-28-102-017-0000 25-28-110-031-0000 25-29-210-008-0000 25-19-212-006-0000 25-19-212-006-0000 25-28-101-038-0000 25-28-101-038-0000 25-21-327-002-0000 25-21-327-002-0000 25-21-327-002-0000 25-21-327-002-0000 25-21-327-002-0000 25-21-327-002-0000 25-21-327-002-0000 25-21-327-002-0000 25-21-327-002-0000 25-21-327-002-0000 25-21-327-002-0000 25-21-411-029-0000 25-21-411-029-0000 25-21-426-038-0000 25-21-427-019-0000 25-21-428-038-0000 25-21-428-038-0000 25-21-2101-023-0000 25-21-2101-023-0000 25-21-2101-023-0000 25-21-2101-023-0000 25-21-2101-023-0000 25-21-2101-023-0000 25-21-2101-023-0000 25-21-2101-023-0000 25-21-2101-023-0000 25-21-2101-023-0000 25-21-2101-023-0000 25-21-2101-023-0000 25-21-2101-023-0000 25-21-2104-0000 25-21-2104-0000 25-21-2104-0000 25-21-2104-0000 25-21-2104-0000 25-21-2104-0000 25-21-2104-0000 25-21-2104-0000 25-21-2104-0000 25-21-2104-0000 25-21-2106-007-0000 25-21-2106-007-0000 25-21-116-007-0000 25-21-116-007-0000 25-21-116-007-0000 25-21-116-007-0000 | 10948 S STATE ST 854 W 122ND ST 12125 S GREEN ST 12123 S PEORIA ST 10545 S PERRY AVE 11935 S UNION AVE 12022 S LOWE AVE 846 W 120TH ST 12121 S GREEN ST 10730 S PERRY AVE 11924 S UNION AVE 11924 S UNION AVE 11924 S UNION AVE 755 W 118TH ST 344 W 116TH ST 10565 S WENTWORTH AVE 11804 S PEORIA ST 10229 S UNION AVE 216 W 107TH ST 10229 S UNION AVE 216 W 107TH ST 10236 S WENTWORTH AVE 11526 S WENTWORTH AVE 11520 S UNION AVE 214 W 119TH ST 11818 S PERRY AVE 244 W 111TH PL 10856 S WENTWORTH AVE 25 W 119TH ST 10856 S WENTWORTH AVE 244 W 111TH PL 10856 S WENTWORTH AVE 25 W 119TH ST 10856 S WENTWORTH AVE 20 W 109TH ST 309 W 111TH ST | Owned by City | RS-3 PMD 10 PMD 10 PMD 10 RS-3 RS-3 RS-3 PMD 10 RS-3 RS-3 RS-3 RS-3 C1-1 RS-3 RS-3 RS-3 C1-1 RS-2 RS-2 RS-3 RS-3 RS-3 RS-3 RS-3 RS-3 RS-3 RS-3 | 34 ROSELAND 34 WEST PULLMAN 34 WEST PULLMAN 34 WEST PULLMAN 34 NEST PULLMAN 34 WEST PULLMAN 34 WEST PULLMAN 34 WEST PULLMAN 35 WEST PULLMAN 36 WEST PULLMAN 36 WEST PULLMAN 37 WEST PULLMAN 37 WEST PULLMAN 38 WEST PULLMAN 39 WEST PULLMAN 30 WEST PULLMAN 30 WEST PULLMAN 30 WEST PULLMAN 31 WEST PULLMAN 32 WEST PULLMAN 33 WEST PULLMAN 34 WEST PULLMAN 34 WEST PULLMAN 36 WEST PULLMAN 37 WEST PULLMAN 38 WEST PULLMAN 39 WEST PULLMAN 30 WEST PULLMAN 31 WEST PULLMAN 31 WEST PULLMAN 32 WEST PULLMAN 33 WEST PULLMAN 34 WEST PULLMAN 36 WEST PULLMAN 37 WEST PULLMAN 38 WEST PULLMAN 39 WEST PULLMAN 39 WEST PULLMAN 30 WEST PULLMAN 31 WEST PULLMAN 32 WEST PULLMAN 33 WEST PULLMAN 34 WEST PULLMAN 34 WEST PULLMAN 35 WEST PULLMAN 36 WEST PULLMAN 37 WEST PULLMAN 38 WEST PULLMAN 39 WEST PULLMAN 39 WEST PULLMAN 30 WEST PULLMAN 30 WEST PULLMAN 31 WEST PULLMAN 32 WEST PULLMAN 33 WEST PULLMAN 34 WEST PULLMAN 34 WEST PULLMAN 35 WEST PULLMAN 36 WEST PULLMAN 37 WEST PULLMAN 38 WEST PULLMAN 39 WEST PULLMAN 30 WEST PULLMAN 30 WEST PULLMAN 31 WEST PULLMAN 32 WEST PULLMAN 34 WEST PULLMAN 34 WEST PULLMAN 35 WEST PULLMAN 36 WEST PULLMAN 37 WEST PULLMAN 38 WEST PULLMAN 39 WEST PULLMAN 39 WEST PULLMAN 30 WEST PULLMAN 30 WEST PULLMAN 31 WEST PULLMAN 31 WEST PULLMAN 32 WEST PULLMAN 33 WEST PULLMAN 34 WEST PULLMAN 36 WEST PULLMAN 37 WEST PULLMAN 38 WEST PULLMAN 39 WEST PULLMAN 30 WEST PULLMAN 30 WEST PULLMAN 31 WEST PULLMAN 31 WEST PULLMAN 32 WEST PULLMAN 34 WEST PULLMAN 34 WEST PULLMAN 35 WEST PULLMAN 36 WEST PULLMAN 37 WEST PULLMAN 37 WEST PULLMAN 38 WEST PULLMAN 39 WEST PULLMAN 30 WEST PULLMAN 30 WEST PULLMAN 31 WEST PULLMAN 31 WEST PULLMAN 31 WEST PULLMAN 32 WEST PULLMAN 34 WEST PULLMAN | Partially Verified Unverified - | 7/14/2010 |

| 25-19-204-006-0000 | 11118 S ASHLAND AVE | Owned by City - | RS-3 | 34 MORGAN PARK | Partially Verified | 10/29/1970 - |
|------------------------------------------|----------------------------------------------|------------------------------------|----------------|------------------------------------|--------------------------------------|--------------|
| 25-19-410-039-0000 | 11747 S VINCENNES AVE | Owned by City - | RS-2 | 34 MORGAN PARK | Verified | 8/8/2006 - |
| 25-28-101-016-0000 | 11927 S EMERALD AVE | Owned by City - Owned by City - | RS-3 | 34 WEST PULLMAN | Unverified - | - |
| 25-28-103-003-0000 25-28-103-006-0000 | 619 W 119TH ST 611 W 119TH ST | Owned by City - Owned by City - | B1-1 B1-1 | 34 WEST PULLMAN 34 WEST PULLMAN | Unverified - Unverified - | - |
| 25-28-103-043-0000 | 602 W 120TH ST | Owned by City - | RT-4 | 34 WEST PULLMAN | Unverified - | _ |
| 25-28-101-042-0000 | 11906 S UNION AVE | Owned by City - | C1-1 | 34 WEST PULLMAN | Unverified - | - |
| 25-28-105-004-0000 | 517 W 119TH ST | Owned by City - | B1-1 | 34 WEST PULLMAN | Unverified - | - |
| 25-28-107-029-0000 | 11958 S STEWART AVE | Owned by City - | RS-3 | 34 WEST PULLMAN | Unverified - | - |
| 25-28-110-003-0000 | 649 W 120TH ST | Owned by City - | RT-4 | 34 WEST PULLMAN | Unverified - | - |
| 25-29-201-001-0000 | 953 W 119TH ST | Owned by City - | PMD 10 | 34 WEST PULLMAN | Unverified - | = |
| 25-28-112-005-0000 | 12011 S WALLACE ST | Owned by City - | RS-3 | 34 WEST PULLMAN | Unverified - | = |
| 25-28-125-022-0000 | 12222 S UNION AVE | Owned by City - | RS-3 | 34 WEST PULLMAN | Unverified - | - |
| 25-28-304-015-0000 | 12327 S WALLACE ST | Owned by City - | RS-3 | 34 WEST PULLMAN | Unverified - | - |
| 25-16-213-022-0000 | 10561 S WENTWORTH AVE | Owned by City - | RS-3 | 34 ROSELAND | Unverified - | - |
| 25-21-402-009-0000 | 11517 S PRINCETON AVE | Owned by City - | RS-3 | 34 WEST PULLMAN | Unverified - | = |
| 25-21-404-055-0000 | 144 W 116TH ST | Owned by City - | RS-3 | 34 WEST PULLMAN | Unverified - | - |
| 25-21-407-027-0000 | 18 W 116TH ST | Owned by City - | RS-3 | 34 WEST PULLMAN | Unverified - | - |
| 25-16-217-019-0000 | 309 W 106TH PL | Owned by City - | RS-2 | 34 ROSELAND | Unverified - | - |
| 25-16-217-082-0000 | 10654 S WENTWORTH AVE | Owned by City - | B1-1 | 34 ROSELAND | Unverified - | - |
| 25-16-306-032-0000 25-21-107-026-0000 | 10744 S EGGLESTON AVE 11116 S STEWART AVE | Owned by City - | RS-2 RS-3 | 34 ROSELAND 34 ROSELAND | Unverified - Unverified - | = |
| 25-21-424-008-0000 | 11815 S PRINCETON AVE | Owned by City - Owned by City - | RS-3 | 34 WEST PULLMAN | Unverified - | _ |
| 25-21-201-003-0000 | 247 W 111TH ST | Owned by City - | RS-3 | 34 ROSELAND | Unverified - | = |
| 25-16-412-037-0000 | 10848 S WENTWORTH AVE | Owned by City - | RS-3 | 34 ROSELAND | Unverified - | = |
| 25-21-206-026-0000 | 104 W 112TH ST | Owned by City - | RS-3 | 34 ROSELAND | Unverified - | - |
| 25-21-217-024-0000 | 306 W 114TH ST | Owned by City - | RS-3 | 34 ROSELAND | Unverified - | - |
| 25-17-309-012-0000 | 10826 S BISHOP ST | Owned by City - | RS-3 | 34 MORGAN PARK | Unverified - | = |
| 25-16-128-023-0000 | 10632 S EGGLESTON AVE | Owned by City - | RS-2 | 34 ROSELAND | Unverified - | = |
| 25-16-202-051-0000 | 116 W 103RD PL | Owned by City - | RS-3 | 34 ROSELAND | Unverified - | - |
| 25-21-229-052-0000 | 67 W 114TH ST | Owned by City - | RS-3 | 34 ROSELAND | Unverified - | - |
| 25-16-206-019-0000 | 249 W 104TH ST | Owned by City - | RS-3 | 34 ROSELAND | Unverified - | - |
| 25-16-206-026-0000 | 229 W 104TH ST | Owned by City - | RS-3 | 34 ROSELAND | Unverified - | - |
| 25-16-206-056-0000 | 236 W 104TH PL | Owned by City - | RS-2 | 34 ROSELAND | Unverified - | - |
| 25-16-211-043-0000 | 306 W 106TH ST | Owned by City - | RS-2 | 34 ROSELAND | Verified | 1/25/1996 - |
| 25-16-329-009-0000 | 11037 S EGGLESTON AVE | Owned by City - | M1-1 | 34 ROSELAND | Unverified - | - |
| 25-29-209-044-0000 | 12150 S GREEN ST | Owned by City - | PMD 10 | 34 WEST PULLMAN 34 WEST PULLMAN | Unverified - | - |
| 25-29-209-004-0000 25-21-320-001-0000 | 12113 S PEORIA ST | Owned by City - | PMD 10 RS-2 | 34 WEST PULLMAN | Unverified - Verified | 4/1/2002 - |
| 25-28-113-003-0000 | 11741 S HALSTED ST 517 W 120TH ST | Owned by City - Owned by City - | RT-4 | 34 WEST PULLMAN | Verified | 4/23/2002 - |
| 25-29-209-033-0000 | 12144 S GREEN ST | Owned by City - | PMD 10 | 34 WEST PULLMAN | Unverified - | 4/23/2002 |
| 25-20-127-030-0000 | 1442 W 115TH ST | Owned by City - | RS-2 | 34 MORGAN PARK | Verified | 8/7/2002 - |
| 25-28-103-009-0000 | 601 W 119TH ST | Owned by City - | B1-1 | 34 WEST PULLMAN | Unverified - | |
| 25-29-106-023-0000 | 12155 S ASHLAND AVE | Owned by City - | RS-2 | 34 WEST PULLMAN | Unverified - | - |
| 25-28-109-011-0000 | 719 W 120TH ST | Owned by City - | RS-3 | 34 WEST PULLMAN | Unverified - | - |
| 25-28-110-032-0000 | 12026 S LOWE AVE | Owned by City - | RS-3 | 34 WEST PULLMAN | Unverified - | = |
| 25-29-201-021-0000 | 11953 S PEORIA ST | Owned by City - | PMD 10 | 34 WEST PULLMAN | Unverified - | = |
| 25-29-210-006-0000 | 12115 S GREEN ST | Owned by City - | PMD 10 | 34 WEST PULLMAN | Unverified - | - |
| 25-16-206-037-0000 | 328 W 104TH PL | Owned by City - | RS-2 | 34 ROSELAND | Verified | 4/1/2008 - |
| 25-21-405-026-0000 | 11567 S LA SALLE ST | Owned by City - | RS-3 | 34 WEST PULLMAN | Unverified - | - |
| 25-21-107-025-0000 | 11114 S STEWART AVE | Owned by City - | RS-3 | 34 ROSELAND | Unverified - | = |
| 25-16-411-025-0000 | 338 W 109TH ST | Owned by City - | RS-3 | 34 ROSELAND | Unverified - | - |
| 25-16-411-035-0000 | 312 W 109TH ST | Owned by City - | RS-3 | 34 ROSELAND | Unverified - | - |
| 25-16-412-039-0000 | 10854 S WENTWORTH AVE | Owned by City - | RS-3 | 34 ROSELAND | Unverified - | - |
| 25-16-417-008-0000 | 10925 S WENTWORTH AVE | Owned by City - | RS-3 | 34 ROSELAND | Unverified - | = |
| 25-16-417-019-0000 25-21-205-024-0000 | 105 W 109TH ST 254 W 112TH ST | Owned by City - Owned by City - | RS-3 RS-3 | 34 ROSELAND 34 ROSELAND | Unverified - Unverified - | - |
| 25-21-206-027-0000 | 100 W 112TH ST | Owned by City - | RS-3 | 34 ROSELAND | Unverified - | _ |
| 25-21-207-026-0000 | 48 W 112TH ST | Owned by City - | RS-3 | 34 ROSELAND | Unverified - | _ |
| 25-21-213-009-0000 | 229 W 112TH PL | Owned by City - | RS-3 | 34 ROSELAND | Unverified - | = |
| 25-21-228-028-0000 | 134 W 115TH ST | Owned by City - | RS-3 | 34 ROSELAND | Unverified - | - |
| 25-19-206-004-0000 | 1605 W PRYOR AVE | Owned by City - | RM-5 | 34 MORGAN PARK | Unverified - | = |
| 25-19-206-008-0000 | 1620 W MONTEREY AVE | Owned by City - | RT-4 | 34 MORGAN PARK | Unverified - | - |
| 25-16-423-011-0000 | 323 W 110TH ST | Owned by City - | RS-3 | 34 ROSELAND | Unverified - | - |
| 25-16-202-006-0000 | 139 W 103RD ST | Owned by City - | RS-3 | 34 ROSELAND | Unverified - | - |
| 25-20-416-039-0000 | 11744 S SANGAMON ST | Owned by City - | RS-3 | 34 WEST PULLMAN | Unverified - | = |
| 25-20-417-011-0000 | 11729 S SANGAMON ST | Owned by City - | RS-3 | 34 WEST PULLMAN | Unverified - | - |
| 25-17-330-029-0000 | 1240 W 110TH PL | Owned by City - | RS-3 | 34 MORGAN PARK | Unverified - | - |
| 25-16-427-007-0000 | 331 W 110TH PL | Owned by City - Owned by City - | RS-3 | 34 ROSELAND | Unverified - | = |
| 25-28-101-030-0000 | 11928 S UNION AVE | Owned by City - Owned by City - | RS-3 | 34 WEST PULLMAN | Unverified - Partially Verified - | - |
| 25-28-102-040-0000 25-28-103-005-0000 | 636 W 120TH ST 615 W 119TH ST | Owned by City - | RT-4 B1-1 | 34 WEST PULLMAN 34 WEST PULLMAN | Verified - | 1/10/2005 - |
| 25-16-423-020-0000 | 346 W 110TH PL | Owned by City - | RS-3 | 34 ROSELAND | Unverified - | 1/10/2003 |
| 25-19-406-015-0000 | 11608 S WATKINS AVE | Owned by City - | RS-2 | 34 MORGAN PARK | Verified | 10/24/2006 - |
| 25-28-113-025-0000 | 12002 S NORMAL AVE | Owned by City - | RS-3 | 34 WEST PULLMAN | Partially Verified | 11/5/1984 - |
| 25-29-209-017-0000 | 12102 S GREEN ST | Owned by City - | PMD 10 | 34 WEST PULLMAN | Unverified - | = |
| 25-28-103-004-0000 | 617 W 119TH ST | Owned by City - | B1-1 | 34 WEST PULLMAN | Unverified - | - |
| 25-28-103-027-0000 | 11914 S WALLACE ST | Owned by City - | RS-3 | 34 WEST PULLMAN | Unverified - | - |
| 25-28-102-001-0000 | 655 W 119TH ST | Owned by City - | B1-1 | 34 WEST PULLMAN | Unverified - | - |
| 25-28-109-019-0000 | 12032 S UNION AVE | Owned by City - | RS-3 | 34 WEST PULLMAN | Unverified - | - |
| 25-29-201-013-0000 | 915 W 119TH ST | Owned by City - | PMD 10 | 34 WEST PULLMAN | Unverified - | = |
| 25-29-201-017-0000 | 901 W 119TH ST | Owned by City - | PMD 10 | 34 WEST PULLMAN | Unverified - | - |
| 25-29-202-002-0000 | 844 W 120TH ST | Owned by City - | PMD 10 | 34 WEST PULLMAN | Unverified - | - |
| 25-21-327-001-0000 | 11807 S HALSTED ST 10610 S LAFAYETTE AVE | Owned by City - Owned by City - | C1-1 | 34 WEST PULLMAN | Unverified - | - |
| 25-16-215-053-0000 25-16-217-006-0000 | 339 W 106TH PL | Owned by City - Owned by City - | RS-3 RS-2 | 34 ROSELAND 34 ROSELAND | Unverified - Unverified - | - |
| 25-16-217-006-0000 | 341 W 106TH PL | Owned by City - | RS-2 | 34 ROSELAND 34 ROSELAND | Unverified - | - |
| 25-20-104-037-0000 | 1300 W 112TH ST | Owned by City - | RS-2 | 34 MORGAN PARK | Unverified - | |
| 25-21-123-002-0000 | 11305 S EGGLESTON AVE | Owned by City - | RS-2 | 34 ROSELAND | Unverified - | - |
| 25-16-417-003-0000 | 10909 S WENTWORTH AVE | Owned by City - | RS-3 | 34 ROSELAND | Unverified - | - |
| 25-21-226-028-0000 | 11438 S YALE AVE | Owned by City - | RS-3 | 34 ROSELAND | Unverified - | - |
| 25-16-104-015-0000 | 509 W 103RD ST | Owned by City - | B3-1 | 34 ROSELAND | Unverified - | - |
| 25-17-323-011-0000 | 1409 W 109TH PL | Owned by City - | RS-3 | 34 MORGAN PARK | Unverified - | - |
| 25-17-324-010-0000 | 1335 W 109TH PL | Owned by City - | RS-3 | 34 MORGAN PARK | Unverified - | - |
| 25-16-202-062-0000 | 44 W 103RD PL | Owned by City - | RS-3 | 34 ROSELAND | Unverified - | - |
| 25-21-229-007-0000 | 45 W 114TH ST | Owned by City - | RS-3 | 34 ROSELAND | Unverified - | - |
| 25-21-229-012-0000 | 27 W 114TH ST | Owned by City - | RS-3 | 34 ROSELAND | Unverified - | - |
| 25-21-229-050-0000 | 11432 S STATE ST | Owned by City - | RS-3 | 34 ROSELAND | Unverified - | Ē |
| 25-20-416-024-0000 25-16-205-014-0000 | 11706 S SANGAMON ST 56 W 104TH ST | Owned by City - Owned by City - | RS-3 RS-3 | 34 WEST PULLMAN 34 ROSELAND | Unverified - Unverified - | - |
| 25-16-205-014-0000 25-16-206-020-0000 | 247 W 104TH ST | Owned by City - | RS-3 | 34 ROSELAND 34 ROSELAND | Unverified - | - |
| 5000 | | | | | | |
| | | | | | | |

| 25-16-206-063-0000 | 214 W 104TH PL | Owned by City - | RS-2 | 34 ROSELAND | Unverified | |
|------------------------------------------|--------------------------------------------|------------------------------------|--------------|------------------------------------|----------------------------------|------------|
| 25-28-101-029-0000 | 11926 S UNION AVE | Owned by City - | RS-3 | 34 WEST PULLMAN | Unverified | - |
| 25-29-209-034-0000 | 856 W 122ND ST | Owned by City - Owned by City - | PMD 10 | 34 WEST PULLMAN | Unverified | - |
| 25-28-101-026-0000 25-21-404-005-0000 | 11914 S UNION AVE 145 W 115TH ST | Owned by City - Owned by City - | RS-3 RS-3 | 34 WEST PULLMAN 34 WEST PULLMAN | Unverified Verified | 3/3/2010 - |
| 25-16-423-019-0000 | 348 W 110TH PL | Owned by City - | RS-3 | 34 ROSELAND | Unverified | 3/3/2010 |
| 25-28-103-026-0000 | 614 W 120TH ST | Owned by City - | RT-4 | 34 WEST PULLMAN | Unverified | _ |
| 25-28-109-003-0000 | 721 W 120TH ST | Owned by City - | RS-3 | 34 WEST PULLMAN | Unverified | |
| 25-29-201-014-0000 | 909 W 119TH ST | Owned by City - | PMD 10 | 34 WEST PULLMAN | Unverified | |
| 25-29-210-003-0000 | 12109 S GREEN ST | Owned by City - | PMD 10 | 34 WEST PULLMAN | Unverified | |
| 25-32-201-001-0000 | 959 W 127TH ST | Owned by City - | RS-2 | 34 WEST PULLMAN | Unverified | |
| 25-28-119-042-0000 | 12103 S LOWE AVE | Owned by City - | RS-3 | 34 WEST PULLMAN | Unverified | - |
| 25-28-101-037-0000 | 11946 S UNION AVE | Owned by City - | RS-3 | 34 WEST PULLMAN | Unverified | - |
| 25-20-418-035-0000 25-16-218-009-0000 | 11700 S HALSTED ST 145 W 106TH PL | Owned by City - Owned by City - | B3-1 RS-3 | 34 WEST PULLMAN 34 ROSELAND | Unverified Unverified | |
| 25-16-400-033-0000 | 344 W 107TH PL | Owned by City - | RS-2 | 34 ROSELAND | Unverified | |
| 25-16-408-017-0000 | 252 W 108TH PL | Owned by City - | RS-3 | 34 ROSELAND | Unverified | _ |
| 25-21-422-021-0000 | 354 W 119TH ST | Owned by City - | B1-1 | 34 WEST PULLMAN | Unverified | |
| 25-16-412-001-0000 | 259 W 108TH PL | Owned by City - | RS-3 | 34 ROSELAND | Unverified | |
| 25-16-419-019-0000 | 334 W 110TH ST | Owned by City - | RS-3 | 34 ROSELAND | Unverified | - |
| 25-16-419-028-0000 | 308 W 110TH ST | Owned by City - | RS-3 | 34 ROSELAND | Unverified | |
| 25-21-208-025-0000 | 306 W 112TH PL | Owned by City - | RS-3 | 34 ROSELAND | Unverified | - |
| 25-21-218-003-0000 | 249 W 113TH ST | Owned by City - | RS-3 | 34 ROSELAND | Unverified | - |
| 25-17-307-005-0000 | 1245 W 107TH PL | Owned by City - | RS-3 | 34 MORGAN PARK | Unverified | - |
| 25-16-422-031-0000 | 10932 S STATE ST | Owned by City - | RS-3 RS-2 | 34 ROSELAND | Unverified | - |
| 25-16-107-033-0000 25-16-202-005-0000 | 446 W 104TH ST 143 W 103RD ST | Owned by City - Owned by City - | RS-3 | 34 ROSELAND 34 ROSELAND | Unverified Unverified | |
| 25-16-202-059-0000 | 54 W 103RD PL | Owned by City - | RS-3 | 34 ROSELAND | Unverified | |
| 25-21-230-017-0000 | 3 W 114TH PL | Owned by City - | RS-3 | 34 ROSELAND | Unverified | _ |
| 25-21-309-002-0000 | 423 W 115TH ST | Owned by City - | RS-3 | 34 WEST PULLMAN | Unverified | _ |
| 25-16-206-022-0000 | 241 W 104TH ST | Owned by City - | RS-3 | 34 ROSELAND | Unverified | |
| 25-29-109-026-0000 | 12114 S LOOMIS ST | Owned by City - | RT-4 | 34 WEST PULLMAN | Unverified | |
| 25-21-429-008-0000 | 11823 S LAFAYETTE AVE | Owned by City - | RS-3 | 34 WEST PULLMAN | Unverified | - |
| 25-28-104-025-0000 | 552 W 120TH ST | Owned by City - | RT-4 | 34 WEST PULLMAN | Partially Verified | |
| 25-28-109-009-0000 | 701 W 120TH ST | Owned by City - | RT-4 | 34 WEST PULLMAN | Unverified | |
| 25-21-417-005-0000 | 215 W 117TH ST | Owned by City - | RS-3 | 34 WEST PULLMAN | Unverified | |
| 25-28-303-030-0000 | 12342 S WALLACE ST | Owned by City - | RS-3 | 34 WEST PULLMAN | Unverified | - |
| 25-16-202-063-0000 | 46 W 103RD PL | Owned by City - | RS-3 | 34 ROSELAND | Partially Verified | - |
| 25-21-419-024-0000 25-28-101-017-0000 | 11732 S PERRY AVE 11929 S EMERALD AVE | Owned by City - Owned by City - | RS-3 RS-3 | 34 WEST PULLMAN 34 WEST PULLMAN | Unverified Unverified | - |
| 25-28-101-017-0000 | 12001 S WALLACE ST | Owned by City - | RT-4 | 34 WEST PULLMAN | Partially Verified | |
| 25-28-200-004-0000 | 349 W 119TH ST | Owned by City - | B1-1 | 34 WEST PULLMAN | Unverified | |
| 25-21-429-045-0000 | 11832 S STATE ST | Owned by City - | RS-3 | 34 WEST PULLMAN | Unverified | _ |
| 25-21-330-045-0000 | 658 W 119TH ST | Owned by City - | B1-1 | 34 WEST PULLMAN | Unverified | |
| 25-28-108-020-0000 | 12002 S EMERALD AVE | Owned by City - | RS-3 | 34 WEST PULLMAN | Partially Verified | |
| 25-29-109-020-0000 | 12100 S LOOMIS ST | Owned by City - | RT-4 | 34 WEST PULLMAN | Unverified | |
| 25-28-113-010-0000 | 12019 S PARNELL AVE | Owned by City - | RS-3 | 34 WEST PULLMAN | Unverified | |
| 25-17-412-046-0000 | 1111 W 110TH ST | Owned by City - | RS-3 | 34 MORGAN PARK | Partially Verified | - |
| 25-20-224-008-0000 | 11440 S CARPENTER ST | Owned by City - | RS-2 | 34 MORGAN PARK | Unverified | - |
| 25-20-412-008-0000 | 820 W 117TH ST | Owned by City - | RS-3 | 34 WEST PULLMAN | Unverified | - |
| 25-21-421-026-0000 25-20-418-005-0000 | 11757 S LAFAYETTE AVE 11711 S PEORIA ST | Owned by City - Owned by City - | RS-3 RS-3 | 34 WEST PULLMAN 34 WEST PULLMAN | Unverified Unverified | - |
| 25-16-424-001-0000 | 257 W 110TH ST | Owned by City - | RS-3 | 34 ROSELAND | Partially Verified | |
| 25-19-406-017-0000 | 11616 S WATKINS AVE | Owned by City - | RS-2 | 34 MORGAN PARK | Unverified | _ |
| 25-18-416-001-0000 | 11002 S ASHLAND AVE | Owned by City - | RS-3 | 34 MORGAN PARK | Unverified | _ |
| 25-09-324-036-0000 | 732 W 103RD ST | Owned by City - | RS-3 | 34 WASHINGTON HEIGHTS | Partially Verified | - |
| 25-19-224-038-0000 | 1930 W 115TH ST | Owned by City - | B1-1 | 34 MORGAN PARK | Unverified | |
| 25-29-109-025-0000 | 12112 S LOOMIS ST | Owned by City - | RT-4 | 34 WEST PULLMAN | Unverified | |
| 25-28-112-003-0000 | 549 W 120TH ST | Owned by City - | RT-4 | 34 WEST PULLMAN | Unverified | - |
| 25-17-313-024-0000 | 1348 W 109TH ST | Owned by City - | RS-3 | 34 MORGAN PARK | Unverified | |
| 25-28-101-025-0000 | 11953 S EMERALD AVE | Owned by City - | RT-4 | 34 WEST PULLMAN | Partially Verified | - |
| 25-29-109-029-0000 25-16-204-028-0000 | 12122 S LOOMIS ST 122 W 104TH ST | Owned by City - Owned by City - | RT-4 B2-2 | 34 WEST PULLMAN 34 ROSELAND | Unverified Unverified | - |
| 25-29-210-010-0000 | 12125 S GREEN ST | Owned by City - | PMD 10 | 34 WEST PULLMAN | Unverified | |
| 25-21-329-041-0000 | 710 W 119TH ST | Owned by City - | B1-1 | 34 WEST PULLMAN | Unverified | _ |
| 25-16-419-027-0000 | 310 W 110TH ST | Owned by City - | RS-3 | 34 ROSELAND | Partially Verified | |
| 25-28-106-026-0000 | 11918 S EGGLESTON AVE | Owned by City - | RS-3 | 34 WEST PULLMAN | Unverified | |
| 25-17-318-007-0000 | 1425 W 109TH ST | Owned by City - | RS-3 | 34 MORGAN PARK | Unverified | |
| 25-16-204-017-0000 | 119 W 103RD PL | Owned by City - | RS-3 | 34 ROSELAND | Partially Verified | |
| 25-28-104-007-0000 | 537 W 119TH ST | Owned by City - | B1-1 | 34 WEST PULLMAN | Unverified | |
| 25-16-210-063-0000 | 238 W 105TH PL | Owned by City - | RS-2 | 34 ROSELAND | Partially Verified | |
| 25-16-428-014-0000 25-21-405-007-0000 | 213 W 110TH PL 107 W 115TH ST | Owned by City - Owned by City - | RS-3 RS-3 | 34 ROSELAND 34 WEST PULLMAN | Partially Verified Unverified | - |
| 25-20-418-034-0000 | 823 W 117TH ST | Owned by City - | RS-3 | 34 WEST PULLMAN | Partially Verified | |
| 25-17-222-028-0000 | 10510 S HALSTED ST | Owned by City - | R3-3 B3-1 | 34 WASHINGTON HEIGHTS | Unverified | |
| 25-29-210-005-0000 | 12113 S GREEN ST | Owned by City - | PMD 10 | 34 WEST PULLMAN | Unverified | _ |
| 25-29-109-027-0000 | 12118 S LOOMIS ST | Owned by City - | RT-4 | 34 WEST PULLMAN | Unverified | - |
| 25-29-109-023-0000 | 12108 S LOOMIS ST | Owned by City - | RT-4 | 34 WEST PULLMAN | Unverified | - |
| 25-17-318-005-0000 | 1429 W 109TH ST | Owned by City - | RS-3 | 34 MORGAN PARK | Unverified | |
| 25-19-224-037-0000 | 1938 W 115TH ST | Owned by City - | RS-3 | 34 MORGAN PARK | Unverified | |
| 25-21-405-027-0000 | 11571 S LA SALLE ST | Owned by City - | RS-3 | 34 WEST PULLMAN | Unverified | |
| 25-21-427-014-0000 | 11835 S LA SALLE ST | Owned by City - | RS-3 | 34 WEST PULLMAN | Unverified | |
| 25-19-227-025-0000 | 11452 S DAVOL ST | Owned by City - | RS-2 | 34 MORGAN PARK | Unverified | - |
| 25-28-109-001-0000 25-21-429-041-0000 | 725 W 120TH ST 11825 S LAFAYETTE AVE | Owned by City - Owned by City - | RS-3 RS-3 | 34 WEST PULLMAN 34 WEST PULLMAN | Partially Verified Unverified | - |
| 25-21-332-021-0000 | 11816 S PARNELL AVE | Owned by City - | RS-2 | 34 WEST PULLMAN | Unverified | |
| 25-28-200-003-0000 | 353 W 119TH ST | Owned by City - | B1-1 | 34 WEST PULLMAN | Unverified | _ |
| 25-28-125-018-0000 | 12212 S UNION AVE | Owned by City - | RS-3 | 34 WEST PULLMAN | Unverified | - |
| 25-21-403-022-0000 | 11541 S YALE AVE | Owned by City - | RS-3 | 34 WEST PULLMAN | Unverified | - |
| 25-17-330-046-0000 | 1222 W 110TH PL | Owned by City - | RS-3 | 34 MORGAN PARK | Unverified | |
| 25-21-402-008-0000 | 11515 S PRINCETON AVE | Owned by City - | RS-3 | 34 WEST PULLMAN | Unverified | - |
| 25-21-300-026-0000 | 720 W 116TH ST | Owned by City - | RS-2 | 34 WEST PULLMAN | Partially Verified | - |
| 25-20-219-006-0000 | 11357 S MAY ST | Owned by City - | RS-2 | 34 MORGAN PARK | Partially Verified | - |
| 25-21-405-008-0000 25-21-424-025-0000 | 103 W 115TH ST 11836 S YALE AVE | Owned by City - | RS-3 RS-3 | 34 WEST PULLMAN 34 WEST PULLMAN | Unverified Unverified | - |
| 25-21-410-006-0000 | 11615 S PRINCETON AVE | Owned by City - Owned by City - | RS-3 | 34 WEST PULLMAN | Unverified | - |
| 25-28-200-001-0000 | 359 W 119TH ST | Owned by City - | B1-1 | 34 WEST PULLMAN | Unverified | |
| 25-28-107-039-0000 | 419 W 119TH ST | Owned by City - | B1-1 | 34 WEST PULLMAN | Unverified | - |
| 25-19-225-022-0000 | 11479 S CHURCH ST | Owned by City - | RS-2 | 34 MORGAN PARK | Unverified | - |
| 25-21-426-022-0000 | 11838 S LA SALLE ST | Owned by City - | RS-3 | 34 WEST PULLMAN | Unverified | - |
| 25-20-209-031-0000 | 1022 W 112TH PL | Owned by City - | RS-2 | 34 MORGAN PARK | Partially Verified | - |
| | | | | | | |

| 25-21-308-023-0000 | 444 W 116TH ST | Owned by City - | RS-2 | 34 WEST PULLMAN | Unverified | _ | _ |
|------------------------------------------|------------------------------------|---------------------------------|--------------|------------------------------------|----------------------------------|---|---|
| 25-29-210-011-0000 | 12129 S GREEN ST | Owned by City - | PMD 10 | 34 WEST PULLMAN | Unverified | - | - |
| 25-28-118-013-0000 | 12139 S UNION AVE | Owned by City - | RS-3 | 34 WEST PULLMAN | Unverified | - | - |
| 25-28-113-007-0000 | 12009 S PARNELL AVE | Owned by City - | RS-3 | 34 WEST PULLMAN | Unverified | - | _ |
| 25-18-416-006-0000 | 11028 S ASHLAND AVE | Owned by City - | RS-3 | 34 MORGAN PARK | Unverified | - | - |
| 25-21-404-015-0000 | 11531 S WENTWORTH AVE | Owned by City - | RS-3 | 34 WEST PULLMAN | Unverified | - | - |
| 25-19-227-006-0000 | 11419 S WATKINS AVE | Owned by City - | RS-2 | 34 MORGAN PARK | Unverified | - | - |
| 25-21-106-035-0000 | 11154 S EGGLESTON AVE | Owned by City - | RS-2 | 34 ROSELAND | Partially Verified | - | - |
| 25-20-102-019-0000 | 11123 S BISHOP ST | Owned by City - | RS-2 | 34 MORGAN PARK | Unverified | - | - |
| 25-21-425-038-0000 | 224 W 119TH ST | Owned by City - | B1-1 | 34 WEST PULLMAN | Unverified | - | - |
| 25-28-100-020-0000 | 12000 S EMERALD AVE | Owned by City - | RS-3 | 34 WEST PULLMAN | Partially Verified | _ | _ |
| 25-16-214-023-0000 | 10561 S LA SALLE ST | Owned by City - | RS-3 | 34 ROSELAND | Partially Verified | - | - |
| 25-16-105-001-0000 | 455 W 103RD ST | Owned by City - | RS-3 | 34 ROSELAND | Unverified | - | - |
| 25-17-414-016-0000 | 1158 W 110TH PL | Owned by City - | RS-3 | 34 MORGAN PARK | Partially Verified | _ | _ |
| 25-21-428-006-0000 | 11829 S PERRY AVE | Owned by City - | RS-3 | 34 WEST PULLMAN | Unverified | _ | _ |
| 25-21-411-022-0000 | 11606 S WENTWORTH AVE | Owned by City - | RS-3 | 34 WEST PULLMAN | Partially Verified | _ | _ |
| 25-20-412-007-0000 | 826 W 117TH ST | Owned by City - | RS-3 | 34 WEST PULLMAN | Unverified | - | _ |
| 25-28-113-001-0000 | 525 W 120TH ST | Owned by City - | RT-4 | 34 WEST PULLMAN | Partially Verified | - | _ |
| 25-28-122-029-0000 | 12146 S EGGLESTON AVE | Owned by City - | RS-2 | 34 WEST PULLMAN | Unverified | - | _ |
| 25-17-322-029-0000 | 1534 W 110TH ST | Owned by City - | RS-3 | 34 MORGAN PARK | Unverified | - | _ |
| 25-21-323-031-0000 | 11701 S WALLACE ST | Owned by City - | RS-2 | 34 WEST PULLMAN | Partially Verified | - | _ |
| 25-21-230-007-0000 | 37 W 114TH PL | Owned by City - | RS-3 | 34 ROSELAND | Unverified | _ | _ |
| 25-29-213-081-0000 | 12254 S CARPENTER ST | Owned by City - | RS-2 | 34 WEST PULLMAN | Unverified | _ | _ |
| 25-19-225-021-0000 | 11475 S CHURCH ST | Owned by City - | RS-2 | 34 MORGAN PARK | Partially Verified | - | - |
| 25-20-216-028-0000 | 11312 S MORGAN ST | Owned by City - | RS-2 | 34 MORGAN PARK | Unverified | - | - |
| 25-17-333-007-0000 | 1343 W 110TH PL | Owned by City - | RS-3 | 34 MORGAN PARK | Partially Verified | _ | _ |
| 25-19-202-012-0000 | 11115 S VINCENNES AVE | Owned by City - | B3-1 | 34 MORGAN PARK | Partially Verified | _ | _ |
| 25-20-102-010-0000 | 1413 W 111TH ST | Owned by City - | B3-1 | 34 MORGAN PARK | Unverified | _ | _ |
| 25-16-216-058-0000 | 10622 S STATE ST | Owned by City - | RS-3 | 34 ROSELAND | Partially Verified | _ | _ |
| 25-28-116-008-0000 | 12119 S HALSTED ST | Owned by City - | C1-1 | 34 WEST PULLMAN | Unverified | _ | _ |
| 25-16-202-020-0000 | 61 W 103RD ST | Owned by City - | B3-1 | 34 ROSELAND | Unverified | - | - |
| 25-21-213-013-0000 | 219 W 112TH PL | Owned by City - | RS-3 | 34 ROSELAND | Unverified | - | - |
| 25-28-105-007-0000 | 507 W 119TH ST | Owned by City - | B1-1 | 34 WEST PULLMAN | Unverified | - | - |
| 25-28-107-015-0000 | 11929 S EGGLESTON AVE | Owned by City - | RS-3 | 34 WEST PULLMAN | Unverified | - | - |
| 25-20-419-011-0000 | 11829 S RACINE AVE | Owned by City - | PMD 10 | 34 WEST PULLMAN | Unverified | - | - |
| 25-16-214-014-0000 | 10543 S LA SALLE ST | Owned by City - | RS-3 | 34 ROSELAND | Partially Verified | _ | _ |
| 25-17-324-012-0000 | 1331 W 109TH PL | Owned by City - | RS-3 | 34 MORGAN PARK | Partially Verified | - | - |
| 25-19-223-001-0000 | 11305 S HOMEWOOD AVE | Owned by City - | RS-2 | 34 MORGAN PARK | Unverified | - | - |
| 25-19-414-020-0000 | 11804 S WATKINS AVE | Owned by City - | RS-2 | 34 MORGAN PARK | Unverified | - | - |
| 25-20-216-027-0000 | 11310 S MORGAN ST | Owned by City - | RS-2 | 34 MORGAN PARK | Unverified | - | - |
| 25-16-210-062-0000 | 240 W 105TH PL | Owned by City - | RS-2 | 34 ROSELAND | Partially Verified | - | - |
| 25-28-127-034-0000 | 12248 S WALLACE ST | Owned by City - | RS-3 | 34 WEST PULLMAN | Unverified | - | - |
| 25-21-412-010-0000 | 156 W 117TH ST | Owned by City - | RS-3 | 34 WEST PULLMAN | Unverified | - | - |
| 25-21-329-040-0000 | 714 W 119TH ST | Owned by City - | B1-1 | 34 WEST PULLMAN | Unverified | - | - |
| 25-08-310-006-0000 | 10156 S ELIZABETH ST | Owned by City - | RS-2 | 34 WASHINGTON HEIGHTS | Partially Verified | - | - |
| 25-20-218-005-0000 | 11349 S RACINE AVE | Owned by City - | RS-2 | 34 MORGAN PARK | Unverified | - | - |
| 25-28-116-012-0000 | 12129 S HALSTED ST | Owned by City - | C1-1 | 34 WEST PULLMAN | Unverified | - | - |
| 25-17-319-039-0000 | 1320 W 109TH PL | Owned by City - | RS-3 | 34 MORGAN PARK | Unverified | - | - |
| 25-21-403-035-0000 | 11528 S WENTWORTH AVE | Owned by City - | RS-3 | 34 WEST PULLMAN | Unverified | - | - |
| 25-29-207-005-0000 | 12100 S PEORIA ST | Owned by City - | PMD 10 | 34 WEST PULLMAN | Unverified | - | - |
| 25-21-201-013-0000 | 219 W 111TH ST | Owned by City - | B3-1 | 34 ROSELAND | Unverified | - | - |
| 25-28-103-041-0000 | 608 W 120TH ST | Owned by City - | RT-4 | 34 WEST PULLMAN | Partially Verified | - | - |
| 25-17-330-009-0000 | 1235 W 110TH ST | Owned by City - | RS-3 | 34 MORGAN PARK | Unverified | - | - |
| 25-21-414-014-0000 | 11739 S STEWART AVE | Owned by City - | RS-3 | 34 WEST PULLMAN | Unverified | - | - |
| 25-28-106-014-0000 | 11931 S NORMAL AVE | Owned by City - | RS-3 | 34 WEST PULLMAN | Unverified | - | - |
| 25-29-210-007-0000 | 12119 S GREEN ST | Owned by City - | PMD 10 | 34 WEST PULLMAN | Unverified | - | - |
| 25-28-103-022-0000 | 11947 S LOWE AVE | Owned by City - | RS-3 | 34 WEST PULLMAN | Partially Verified | - | - |
| 25-28-102-009-0000 | 11915 S UNION AVE | Owned by City - | RS-3 | 34 WEST PULLMAN | Unverified | - | - |
| 25-28-108-025-0000 | 12018 S EMERALD AVE | Owned by City - | RS-3 | 34 WEST PULLMAN | Unverified | - | - |
| 25-21-323-004-0000 | 547 W 117TH ST | Owned by City - | RS-2 | 34 WEST PULLMAN | Unverified | - | - |
| 25-17-333-001-0000 | 1357 W 110TH PL | Owned by City - | RS-3 | 34 MORGAN PARK | Partially Verified | - | - |
| 25-28-113-012-0000 | 12027 S PARNELL AVE | Owned by City - | RS-3 | 34 WEST PULLMAN | Unverified | - | - |
| 25-21-330-044-0000 | 636 W 119TH ST | Owned by City - | B1-1 | 34 WEST PULLMAN | Partially Verified | - | - |
| 25-29-210-009-0000 | 12123 S GREEN ST | Owned by City - | PMD 10 | 34 WEST PULLMAN | Unverified | - | - |
| 25-21-426-017-0000 | 11820 S LA SALLE ST | Owned by City - | RS-3 | 34 WEST PULLMAN | Unverified | - | - |
| 25-17-331-025-0000 | 1456 W 111TH ST | Owned by City - | RT-4 | 34 MORGAN PARK | Unverified | - | - |
| 25-29-105-009-0000 | 1405 W 120TH ST | Owned by City - | RS-2 | 34 WEST PULLMAN | Unverified | - | - |
| 25-21-425-035-0000 | 204 W 119TH ST | Owned by City - | B1-1 | 34 WEST PULLMAN | Unverified | - | - |
| 25-16-206-095-0000 | 334 W 104TH PL | Owned by City - | RS-2 | 34 ROSELAND | Partially Verified | - | - |
| 25-28-104-026-0000 25-28-201-010-0000 | 548 W 120TH ST 301 W 119TH ST | Owned by City - Owned by City - | RT-4 B1-1 | 34 WEST PULLMAN 34 WEST PULLMAN | Unverified Partially Verified | - | |
| 25-28-201-010-0000 | | | B1-1 B1-1 | 34 WEST PULLMAN | Unverified | _ | |
| 25-21-331-029-0000 | 624 W 119TH ST 11653 S YALE AVE | Owned by City - Owned by City - | RS-3 | 34 WEST PULLMAN | Unverified | _ | - |
| 25-21-411-019-0000 25-21-334-026-0000 | 448 W 119TH ST | Owned by City - | RS-3 B1-1 | 34 WEST PULLMAN | Unverified | _ | _ |
| 25-16-423-008-0000 | 337 W 110TH ST | Owned by City - | RS-3 | 34 ROSELAND | Partially Verified | _ | _ |
| 25-21-422-012-0000 | 11831 S STEWART AVE | Owned by City - | RS-3 | 34 WEST PULLMAN | Unverified | - | - |
| 25-28-116-014-0000 | 12135 S HALSTED ST | Owned by City - | C1-1 | 34 WEST PULLMAN | Unverified | _ | - |
| 25-28-116-014-0000 | 217 W 111TH ST | Owned by City - | B3-1 | 34 ROSELAND | Unverified | _ | _ |
| 25-21-410-007-0000 | 11619 S PRINCETON AVE | Owned by City - | RS-3 | 34 WEST PULLMAN | Unverified | _ | - |
| 25-28-304-014-0000 | 12327 S WALLACE ST | Owned by City - | RS-3 | 34 WEST PULLMAN | Unverified | _ | _ |
| 25-21-414-011-0000 | 11727 S STEWART AVE | Owned by City - | RS-3 | 34 WEST PULLMAN | Unverified | - | _ |
| 25-17-303-006-0000 | 10726 S LOOMIS ST | Owned by City - | RS-3 | 34 MORGAN PARK | Partially Verified | - | _ |
| 25-21-230-014-0000 | 11 W 114TH PL | Owned by City - | RS-3 | 34 ROSELAND | Partially Verified | - | |
| 25-28-110-001-0000 | 657 W 120TH ST | Owned by City - | RT-4 | 34 WEST PULLMAN | Unverified | - | _ |
| 25-28-110-001-0000 | 12120 S LOOMIS ST | Owned by City - | RT-4 | 34 WEST PULLMAN | Unverified | - | - |
| 25-28-101-012-0000 | 11917 S EMERALD AVE | Owned by City - | RS-3 | 34 WEST PULLMAN | Partially Verified | - | - |
| 25-29-109-031-0000 | 12100 S LOOMIS ST | Owned by City - | RT-4 | 34 WEST PULLMAN | Unverified | - | - |
| 25-29-210-033-0000 | 12138 S HALSTED ST | Owned by City - | M1-1 | 34 WEST PULLMAN | Unverified | - | - |
| 25-20-215-030-0000 | 11256 S CARPENTER ST | Owned by City - | RT-3.5 | 34 MORGAN PARK | Unverified | - | - |
| 25-20-419-010-0000 | 11827 S RACINE AVE | Owned by City - | PMD 10 | 34 WEST PULLMAN | Unverified | - | - |
| 25-28-201-001-0000 | 325 W 119TH ST | Owned by City - | B1-1 | 34 WEST PULLMAN | Unverified | - | - |
| 25-29-109-024-0000 | 12110 S LOOMIS ST | Owned by City - | RT-4 | 34 WEST PULLMAN | Unverified | - | - |
| 25-21-404-016-0000 | 11533 S WENTWORTH AVE | Owned by City - | RS-3 | 34 WEST PULLMAN | Unverified | - | - |
| 25-28-103-040-0000 | 610 W 120TH ST | Owned by City - | RT-4 | 34 WEST PULLMAN | Partially Verified | - | - |
| 25-21-404-036-0000 | 11530 S LA SALLE ST | Owned by City - | RS-3 | 34 WEST PULLMAN | Unverified | - | - |
| 25-28-110-010-0000 | 12027 S UNION AVE | Owned by City - | RS-3 | 34 WEST PULLMAN | Unverified | - | - |
| 25-16-218-002-0000 | 10641 S WENTWORTH AVE | Owned by City - | B3-1 | 34 ROSELAND | Unverified | - | - |
| 25-18-416-002-0000 | 11008 S ASHLAND AVE | Owned by City - | RS-3 | 34 MORGAN PARK | Unverified | - | - |
| 25-19-202-021-0000 | 11235 S VINCENNES AVE | Owned by City - | RS-2 | 34 MORGAN PARK | Partially Verified | - | - |
| 25-28-105-008-0000 | 505 W 119TH ST | Owned by City - | B1-1 | 34 WEST PULLMAN | Partially Verified | Ē | - |
| 25-28-109-004-0000 | 717 W 120TH ST | Owned by City - | RS-3 | 34 WEST PULLMAN | Partially Verified | - | - |
| | | | | | | | |
| | | | | | | | |

| 25-29-109-030-0000 | 12124 S LOOMIS ST | Owned by City | - | RT-4 | 34 WEST PULLMAN | Unverified | - |
|------------------------------------------|----------------------------------------------|--------------------------------|---|--------------|-----------------------------------------|------------------------------------------|-------------|
| 25-29-201-024-0000 | 919 W 119TH ST | Owned by City | - | PMD 10 | 34 WEST PULLMAN | Partially Verified | - |
| 25-16-329-007-0000 25-16-500-006-0000 | 11032 S EGGLESTON AVE 348 W 105TH ST | Owned by City Owned by City | - | M1-1 RS-2 | 34 ROSELAND 34 ROSELAND | Partially Verified Unverified | - |
| 25-19-218-001-0000 | 11301 S VINCENNES AVE | Owned by City | - | RS-2 RS-2 | 34 MORGAN PARK | Unverified | |
| 25-28-116-009-0000 | 12123 S HALSTED ST | Owned by City | | C1-1 | 34 WEST PULLMAN | Unverified | |
| 25-21-421-058-0000 | 11727 S LAFAYETTE AVE | Owned by City | - | RS-3 | 34 WEST PULLMAN | Unverified | = = |
| 25-17-303-025-0000 | 10730 S LOOMIS ST | Owned by City | - | RS-3 | 34 MORGAN PARK | Unverified | |
| 25-21-327-004-0000 | 749 W 118TH ST | Owned by City | - | C1-1 | 34 WEST PULLMAN | Unverified | = = |
| 25-17-324-011-0000 | 1333 W 109TH PL | Owned by City | - | RS-3 | 34 MORGAN PARK | Partially Verified | - |
| 25-16-214-020-0000 25-29-109-021-0000 | 10559 S LA SALLE ST 12102 S LOOMIS ST | Owned by City Owned by City | - | RS-3 RT-4 | 34 ROSELAND 34 WEST PULLMAN | Partially Verified Unverified | |
| 25-17-319-032-0000 | 1338 W 109TH PL | Owned by City | _ | RS-3 | 34 MORGAN PARK | Unverified | = = |
| 25-28-111-021-0000 | 605 W 120TH ST | Owned by City | - | RT-4 | 34 WEST PULLMAN | Partially Verified | |
| 25-20-111-020-0000 | 1209 W 112TH ST | Owned by City | - | RS-2 | 34 MORGAN PARK | Partially Verified | 6/14/2018 - |
| 25-21-400-007-0000 | 343 W 115TH ST | Owned by City | - | RS-3 | 34 WEST PULLMAN | Unverified | - |
| 25-21-329-036-0000 | 724 W 119TH ST | Owned by City | - | B1-1 | 34 WEST PULLMAN | Unverified | - |
| 25-28-109-008-0000 25-19-224-039-0000 | 709 W 120TH ST 1930 W 115TH ST | Owned by City Owned by City | - | RT-4 B1-1 | 34 WEST PULLMAN 34 MORGAN PARK | Unverified Unverified | - |
| 25-21-411-016-0000 | 11647 S YALE AVE | Owned by City | - | RS-3 | 34 WEST PULLMAN | Partially Verified | |
| 25-28-103-044-0000 | 600 W 120TH ST | Owned by City | - | RT-4 | 34 WEST PULLMAN | Unverified | |
| 25-29-209-015-0000 | 12143 S PEORIA ST | Owned by City | - | PMD 10 | 34 WEST PULLMAN | Partially Verified | - |
| 25-21-213-005-0000 | 241 W 112TH PL | Owned by City | - | RS-3 | 34 ROSELAND | Partially Verified | - |
| 25-16-213-027-0000 | 10605 S WENTWORTH AVE | Owned by City | - | RS-3 | 34 ROSELAND | Unverified | - |
| 25-19-406-016-0000 25-09-325-037-0000 | 11612 S WATKINS AVE 10210 S UNION AVE | Owned by City Owned by City | - | RS-2 RS-2 | 34 MORGAN PARK 34 WASHINGTON HEIGHTS | Unverified Partially Verified | - |
| 25-17-323-009-0000 | 1415 W 109TH PL | Owned by City | _ | RS-3 | 34 MORGAN PARK | Unverified | = = |
| 25-28-104-005-0000 | 543 W 119TH ST | Owned by City | - | B1-1 | 34 WEST PULLMAN | Unverified | |
| 25-17-320-039-0000 | 1202 W 109TH PL | Owned by City | - | RS-3 | 34 MORGAN PARK | Unverified | = = |
| 25-20-306-010-0000 | 1235 W 115TH ST | Owned by City | - | B3-2 | 34 WEST PULLMAN | Unverified | - |
| 25-17-320-006-0000 | 1245 W 109TH ST | Owned by City | - | RS-3 | 34 MORGAN PARK | Unverified | - |
| 25-21-401-007-0000 25-29-210-027-0000 | 307 W 115TH ST 12116 S HALSTED ST | Owned by City Owned by City | - | RS-3 M1-1 | 34 WEST PULLMAN 34 WEST PULLMAN | Unverified Unverified | |
| 25-20-225-018-0000 | 1004 W 115TH ST | Owned by City | - | RS-2 | 34 MORGAN PARK | Unverified | |
| 25-28-118-008-0000 | 12121 S UNION AVE | Owned by City | - | RS-3 | 34 WEST PULLMAN | Unverified | - |
| 25-21-331-036-0000 | 600 W 119TH ST | Owned by City | - | B1-1 | 34 WEST PULLMAN | Unverified | = = |
| 25-17-326-009-0000 | 1529 W 110TH ST | Owned by City | - | RS-3 | 34 MORGAN PARK | Partially Verified | - |
| 25-21-404-037-0000 | 11532 S LA SALLE ST | Owned by City | - | RS-3 | 34 WEST PULLMAN | Unverified | - |
| 25-28-110-007-0000 25-21-214-018-0000 | 12015 S UNION AVE 144 W 113TH ST | Owned by City Owned by City | - | RS-3 RS-3 | 34 WEST PULLMAN 34 ROSELAND | Partially Verified Unverified | |
| 25-20-215-045-0000 | 11326 S CARPENTER ST | Owned by City | - | RS-2 | 34 MORGAN PARK | Unverified | |
| 25-21-322-007-0000 | 11755 S LOWE AVE | Owned by City | - | RS-3 | 34 WEST PULLMAN | Unverified | - |
| 25-29-201-020-0000 | 11918 S PEORIA ST | Owned by City | - | PMD 10 | 34 WEST PULLMAN | Partially Verified | = = |
| 25-21-334-025-0000 | 452 W 119TH ST | Owned by City | - | B1-1 | 34 WEST PULLMAN | Unverified | - |
| 25-20-412-021-0000 | 11629 S GREEN ST | Owned by City | - | RS-3 | 34 WEST PULLMAN | Unverified | - |
| 25-28-111-009-0000 25-28-104-008-0000 | 12025 S LOWE AVE 535 W 119TH ST | Owned by City Owned by City | - | RS-3 B1-1 | 34 WEST PULLMAN 34 WEST PULLMAN | Unverified Unverified | - |
| 25-16-206-137-0000 | 334 W 104TH PL | Owned by City | - | RS-2 | 34 ROSELAND | Partially Verified | |
| 25-28-104-031-0000 | 11928 S PARNELL AVE | Owned by City | - | RS-3 | 34 WEST PULLMAN | Unverified | - |
| 25-29-109-022-0000 | 12106 S LOOMIS ST | Owned by City | - | RT-4 | 34 WEST PULLMAN | Unverified | |
| 25-20-225-019-0000 | 1000 W 115TH ST | Owned by City | - | RS-2 | 34 MORGAN PARK | Unverified | - |
| 25-28-118-010-0000 25-28-113-020-0000 | 12127 S UNION AVE 12049 S PARNELL AVE | Owned by City Owned by City | - | RS-3 RS-3 | 34 WEST PULLMAN 34 WEST PULLMAN | Unverified Unverified | - |
| 25-28-201-009-0000 | 305 W 119TH ST | Owned by City | - | B1-1 | 34 WEST PULLMAN | Unverified | |
| 25-28-200-006-0000 | 345 W 119TH ST | Owned by City | - | B1-1 | 34 WEST PULLMAN | Unverified | _ |
| 25-21-421-023-0000 | 11749 S LAFAYETTE AVE | Owned by City | - | RS-3 | 34 WEST PULLMAN | Unverified | = = |
| 25-19-203-014-0000 | 1601 W 111TH ST | Owned by City | - | B3-1 | 34 MORGAN PARK | Partially Verified | - |
| 25-21-421-024-0000 | 11751 S LAFAYETTE AVE | Owned by City | - | RS-3 | 34 WEST PULLMAN | Unverified | - |
| 25-21-407-009-0000 25-28-104-034-0000 | 11537 S LAFAYETTE AVE 11936 S PARNELL AVE | Owned by City Owned by City | - | RS-3 RS-3 | 34 WEST PULLMAN 34 WEST PULLMAN | Unverified Unverified | - |
| 25-20-421-041-0000 | 902 W 119TH ST | Owned by City | _ | B3-1 | 34 WEST PULLMAN | Partially Verified | = = |
| 25-28-105-005-0000 | 515 W 119TH ST | Owned by City | - | B1-1 | 34 WEST PULLMAN | Unverified | |
| 25-20-416-048-0000 | 11746 S SANGAMON ST | Owned by City | - | RS-3 | 34 WEST PULLMAN | Unverified | - |
| 25-21-417-047-0000 | 11718 S WENTWORTH AVE | Owned by City | - | RS-3 | 34 WEST PULLMAN | Partially Verified | - |
| 25-21-330-002-0000 25-19-414-034-0000 | 11805 S UNION AVE 11846 S WATKINS AVE | Owned by City Owned by City | - | RS-3 RS-2 | 34 WEST PULLMAN 34 MORGAN PARK | Unverified Unverified | - |
| 25-28-202-002-0000 | 247 W 119TH ST | Owned by City | - | B1-1 | 34 WEST PULLMAN | Unverified | |
| 25-18-416-003-0000 | 11014 S ASHLAND AVE | Owned by City | - | RS-3 | 34 MORGAN PARK | Partially Verified | _ |
| 25-17-328-001-0000 | 1435 W 110TH ST | Owned by City | - | RS-3 | 34 MORGAN PARK | Unverified | = = |
| 25-29-104-005-0000 | 1447 W 120TH ST | Owned by City | - | RS-2 | 34 WEST PULLMAN | Unverified | - |
| 25-21-316-005-0000 | 11610 S STEWART AVE | Owned by City | - | RS-2 | 34 WEST PULLMAN | Unverified | - |
| 25-16-329-008-0000 25-16-429-014-0000 | 11041 S EGGLESTON AVE 105 W 110TH PL | Owned by City Owned by City | - | M1-1 RS-3 | 34 ROSELAND 34 ROSELAND | Partially Verified Partially Verified | |
| 25-17-331-026-0000 | 1454 W 111TH ST | Owned by City | - | RT-4 | 34 MORGAN PARK | Unverified | |
| 25-28-110-023-0000 | 639 W 120TH ST | Owned by City | - | RT-4 | 34 WEST PULLMAN | Partially Verified | = = |
| 25-29-105-007-0000 | 1409 W 120TH ST | Owned by City | - | RS-2 | 34 WEST PULLMAN | Unverified | - |
| 25-17-319-038-0000 | 1322 W 109TH PL | Owned by City | - | RS-3 | 34 MORGAN PARK | Unverified | - |
| 25-19-224-040-0000 | 1930 W 115TH ST | Owned by City | - | B1-1 | 34 MORGAN PARK | Unverified | - |
| 25-28-116-013-0000 25-29-105-049-0000 | 12133 S HALSTED ST 1419 W 120TH ST | Owned by City Owned by City | - | C1-1 RS-2 | 34 WEST PULLMAN 34 WEST PULLMAN | Unverified Unverified | |
| 25-28-112-002-0000 | 555 W 120TH ST | Owned by City | - | RT-4 | 34 WEST PULLMAN | Unverified | _ |
| 25-16-206-097-0000 | 340 W 105TH ST | Owned by City | - | RS-2 | 34 ROSELAND | Partially Verified | - |
| 25-29-209-016-0000 | 12145 S PEORIA ST | Owned by City | - | PMD 10 | 34 WEST PULLMAN | Partially Verified | |
| 25-17-330-048-0000 | 1200 W 110TH PL | Owned by City | - | RS-3 | 34 MORGAN PARK | Unverified | - |
| 25-16-500-005-0000 25-17-318-006-0000 | 334 W 104TH PL 1427 W 109TH ST | Owned by City Owned by City | - | RS-2 RS-3 | 34 ROSELAND 34 MORGAN PARK | Unverified Unverified | - |
| 25-20-119-051-0000 | 1534 W 114TH PL | Owned by City Owned by City | - | RS-3 RS-2 | 34 MORGAN PARK | Unverified | |
| 25-17-334-046-0000 | 1217 W 110TH PL | Owned by City | - | RS-3 | 34 MORGAN PARK | Unverified | - |
| 25-28-102-041-0000 | 642 W 120TH ST | Owned by City | - | RT-4 | 34 WEST PULLMAN | Unverified | - |
| 25-28-128-014-0000 | 12239 S WALLACE ST | Owned by City | - | RS-3 | 34 WEST PULLMAN | Unverified | - |
| 25-21-216-022-0000 | 335 W 113TH ST | Owned by City | - | RS-3 | 34 ROSELAND | Unverified | |
| 25-16-206-096-0000 25-20-200-018-0000 | 334 W 104TH PL 1117 W 111TH ST | Owned by City Owned by City | - | RS-2 C1-1 | 34 ROSELAND 34 MORGAN PARK | Partially Verified Unverified | |
| 25-28-105-006-0000 | 513 W 119TH ST | Owned by City | - | B1-1 | 34 WEST PULLMAN | Unverified | - |
| 25-28-107-014-0000 | 11927 S EGGLESTON AVE | Owned by City | - | RS-3 | 34 WEST PULLMAN | Unverified | |
| 25-16-402-014-0000 | 219 W 107TH PL | Owned by City | - | RS-2 | 34 ROSELAND | Unverified | - |
| 25-28-305-020-0000 | 12337 S PARNELL AVE | Owned by City | - | RS-3 | 34 WEST PULLMAN | Unverified | - |
| 25-28-112-004-0000 25-21-406-016-0000 | 12009 S WALLACE ST 11559 S PERRY AVE | Owned by City Owned by City | - | RS-3 RS-3 | 34 WEST PULLMAN 34 WEST PULLMAN | Unverified Unverified | - |
| 25-17-303-021-0000 | 10734 S LOOMIS ST | Owned by City | - | RS-3 | 34 MORGAN PARK | Partially Verified | |
| 25-28-126-013-0000 | 12241 S UNION AVE | Owned by City | - | RS-3 | 34 WEST PULLMAN | Unverified | |
| | | | | | | | |

| 25-28-102-035-0000 | 11944 S LOWE AVE | Owned by City - | RS-3 | 34 WEST PULLMAN | Unverified | |
|------------------------------------------|-------------------------------------------|------------------------------------|---------------|-------------------------------------------|--------------------------|---------------------------|
| 25-28-111-022-0000 | 603 W 120TH ST | Owned by City - | RT-4 | 34 WEST PULLMAN | Partially Verified | |
| 25-21-417-024-0000 | 11726 S WENTWORTH AVE | Owned by City - | RS-3 | 34 WEST PULLMAN | Unverified | - |
| 25-21-401-006-0000 | 309 W 115TH ST | Owned by City - Owned by City - | RS-3 | 34 WEST PULLMAN | Unverified | - |
| 25-21-428-024-0000 25-28-201-002-0000 | 11824 S LAFAYETTE AVE 321 W 119TH ST | Owned by City - Owned by City - | RS-3 B1-1 | 34 WEST PULLMAN 34 WEST PULLMAN | Unverified Unverified | |
| 25-21-330-042-0000 | 642 W 119TH ST | Owned by City - | B1-1 | 34 WEST PULLMAN | Unverified | _ |
| 25-21-320-004-0000 | 11749 S HALSTED ST | Owned by City - | RS-2 | 34 WEST PULLMAN | Unverified | |
| 25-28-111-008-0000 | 12021 S LOWE AVE | Owned by City - | RS-3 | 34 WEST PULLMAN | Unverified | |
| 25-28-118-035-0000 | 12111 S UNION AVE | Owned by City - | RS-3 | 34 WEST PULLMAN | Unverified | |
| 25-29-210-037-0000 | 12148 S HALSTED ST | Owned by City - | M1-1 | 34 WEST PULLMAN | Unverified | - |
| 25-21-424-035-0000 25-17-310-005-0000 | 244 W 119TH ST 10817 S BISHOP ST | Owned by City - Owned by City - | RS-3 RT-4 | 34 WEST PULLMAN 34 MORGAN PARK | Unverified Unverified | |
| 25-17-315-013-0000 | 1215 W 108TH PL | Owned by City - | RS-3 | 34 MORGAN PARK | Unverified | |
| 25-21-307-023-0000 | 508 W 116TH ST | Owned by City - | RS-2 | 34 WEST PULLMAN | Unverified | _ |
| 25-16-415-010-0000 | 331 W 109TH ST | Owned by City - | RS-3 | 34 ROSELAND | Partially Verified | |
| 25-28-103-018-0000 | 11939 S LOWE AVE | Owned by City - | RS-3 | 34 WEST PULLMAN | Unverified | |
| 25-21-421-034-0000 | 11626 S STATE ST | Owned by City - | RS-3 | 34 WEST PULLMAN | Unverified | - |
| 25-17-311-023-0000 | 10840 S LOOMIS ST | Owned by City - | POS-2 | 34 MORGAN PARK | Unverified | - |
| 13-34-415-020-0000 13-14-114-004-0000 | 1850 N PULASKI RD 4559 N PULASKI RD | Owned by City - Owned by City - | RS-3 B1-1 | 35 HERMOSA 35 ALBANY PARK | Unverified Unverified | |
| 13-26-408-025-0000 | 2631 N MILWAUKEE AVE | Owned by City - | B3-3 | 35 LOGAN SQUARE | Partially Verified | 9/10/1969 - |
| 13-14-114-005-0000 | 4555 N PULASKI RD | Owned by City - | B1-1 | 35 ALBANY PARK | Unverified | - |
| 13-14-114-001-0000 | 4561 N HARDING AVE | Owned by City - | RS-3 | 35 ALBANY PARK | Unverified | |
| 13-26-217-058-0000 | 2900 N DAWSON AVE | Owned by City - | RS-3 | 35 AVONDALE | Partially Verified | 3/12/2029 - |
| 25-34-106-008-0000 | 3853 W FULLERTON AVE | Owned by City - | B3-1 | 35 LOGAN SQUARE | Unverified | - |
| 13-14-114-002-0000 13-26-217-061-0000 | 4555 N PULASKI RD 2846 N DAWSON AVE | Owned by City - Owned by City - | B1-1 RS-3 | 35 ALBANY PARK 35 AVONDALE | Unverified Unverified | - |
| 13-14-114-003-0000 | 4553 N PULASKI RD | Owned by City - | B1-1 | 35 ALBANY PARK | Unverified | |
| 13-14-118-051-0000 | 4542 N LAWNDALE AVE | Owned by City - | RS-2 | 35 ALBANY PARK | Partially Verified | 4/14/1981 - |
| 13-26-217-010-0000 | 2979 N WISNER AVE | Owned by City - | RS-3 | 35 AVONDALE | Unverified | - ' ' - |
| 13-35-212-010-0000 | 3545 W LYNDALE ST | Owned by City - | RS-3 | 35 LOGAN SQUARE | Partially Verified | - |
| 13-26-226-031-0000 | 2811 N KIMBALL AVE | Owned by City - | B1-3 | 35 AVONDALE | Partially Verified | |
| 13-26-217-060-0000 | 2846 N DAWSON AVE | Owned by City - | RS-3 | 35 AVONDALE | Unverified | - |
| 13-26-217-059-0000 13-33-106-005-0000 | 2846 N DAWSON AVE 2249 N LOREL AVE | Owned by City - Owned by City - | RS-3 RS-3 | 35 AVONDALE 36 BELMONT CRAGIN | Unverified Verified | 9/16/2011 - |
| 13-32-104-005-0000 | 6147 W FULLERTON AVE | Owned by City - | B3-1 | 36 BELMONT CRAGIN | Unverified | |
| 13-33-223-044-0000 | 2046 N LEAMINGTON AVE | Owned by City - | RS-3 | 36 BELMONT CRAGIN | Unverified | _ |
| 16-11-302-038-0000 | 3842 W LAKE ST | Owned by City - | PMD 9 | 37 WEST GARFIELD PARK | Partially Verified | 7/17/1998 - |
| 16-03-429-032-0000 | 4122 W CHICAGO AVE | Owned by City - | C3-1 | 37 HUMBOLDT PARK | Unverified | |
| 16-11-300-011-0000 | 349 N PULASKI RD | Owned by City - | PMD 9 | 37 WEST GARFIELD PARK | Verified | 7/17/1998 - |
| 16-11-300-014-0000 | 335 N PULASKI RD | Owned by City - Owned by City - | PMD 9 | 37 WEST GARFIELD PARK | Verified | 7/17/1998 - |
| 16-11-129-023-0000 16-11-129-017-0000 | 403 N AVERS AVE 417 N AVERS AVE | Owned by City - Owned by City - | RS-3 RS-3 | 37 HUMBOLDT PARK 37 HUMBOLDT PARK | Unverified Unverified | |
| 16-11-127-039-0000 | 426 N SPRINGFIELD AVE | Owned by City - | RS-3 | 37 HUMBOLDT PARK | Unverified | - |
| 16-11-129-036-0000 | 426 N HAMLIN AVE | Owned by City - | RT-4 | 37 HUMBOLDT PARK | Unverified | |
| 16-11-129-034-0000 | 430 N HAMLIN AVE | Owned by City - | RT-4 | 37 HUMBOLDT PARK | Unverified | |
| 16-11-127-011-0000 | 435 N HARDING AVE | Owned by City - | RS-3 | 37 HUMBOLDT PARK | Unverified | |
| 16-11-112-003-0000 | 3853 W HURON ST | Owned by City - | RS-3 | 37 HUMBOLDT PARK | Unverified | - |
| 16-11-101-035-0000 16-11-110-030-0000 | 714 N SPRINGFIELD AVE 3938 W OHIO ST | Owned by City - Owned by City - | RS-3 RS-3 | 37 HUMBOLDT PARK 37 HUMBOLDT PARK | Unverified Unverified | |
| 16-11-112-045-0000 | 3842 W OHIO ST | Owned by City - | RS-3 | 37 HUMBOLDT PARK | Unverified | |
| 16-11-109-002-0000 | 3961 W ERIE ST | Owned by City - | RS-3 | 37 HUMBOLDT PARK | Unverified | _ |
| 16-11-109-003-0000 | 3959 W ERIE ST | Owned by City - | RS-3 | 37 HUMBOLDT PARK | Unverified | |
| 16-09-123-034-0000 | 424 N LOCKWOOD AVE | Owned by City - | RS-3 | 37 AUSTIN | Unverified | |
| 16-09-216-019-0000 | 515 N LARAMIE AVE | Owned by City - | RS-3 | 37 AUSTIN | Unverified | - |
| 16-04-324-004-0000 16-09-124-012-0000 | 843 N CENTRAL AVE 5241 W FERDINAND ST | Owned by City - Owned by City - | RS-3 RS-3 | 37 AUSTIN 37 AUSTIN | Verified Verified | 11/16/2005 - |
| 16-04-424-027-0000 | 5108 W CHICAGO AVE | Owned by City - Owned by City - | B3-1 | 37 AUSTIN | Verified | 6/20/1984 - 7/3/2017 - |
| 16-02-300-018-0000 | 1101 N PULASKI RD | Owned by City - | B3-1 | 37 HUMBOLDT PARK | Unverified | |
| 16-09-124-026-0000 | 5234 W KINZIE ST | Owned by City - | POS-2 | 37 AUSTIN | Partially Verified | 5/1/2003 - |
| 16-11-304-014-0000 | 3828 W LAKE ST | Owned by City - | B3-3 | 37 WEST GARFIELD PARK | Unverified | |
| 16-11-302-033-0000 | 3858 W LAKE ST | Owned by City - | PMD 9 | 37 WEST GARFIELD PARK | Partially Verified | 7/7/1998 - |
| 16-11-109-005-0000 16-03-429-033-0000 | 3955 W ERIE ST 4120 W CHICAGO AVE | Owned by City - | RS-3 C3-1 | 37 HUMBOLDT PARK 37 HUMBOLDT PARK | Unverified Unverified | - |
| 16-11-112-012-0000 | 643 N SPRINGFIELD AVE | Owned by City - Owned by City - | RS-3 | 37 HUMBOLDT PARK | Unverified | |
| 16-11-127-046-0000 | 406 N SPRINGFIELD AVE | Owned by City - | RS-3 | 37 HUMBOLDT PARK | Unverified | _ |
| 16-11-127-038-0000 | 428 N SPRINGFIELD AVE | Owned by City - | RS-3 | 37 HUMBOLDT PARK | Unverified | |
| 16-11-128-006-0000 | 449 N SPRINGFIELD AVE | Owned by City - | RS-3 | 37 HUMBOLDT PARK | Unverified | |
| 16-11-128-004-0000 | 3851 W FERDINAND ST | Owned by City - | RS-3 | 37 HUMBOLDT PARK | Unverified | - |
| 16-11-100-032-0000 16-11-102-024-0000 | 722 N HARDING AVE 728 N AVERS AVE | Owned by City - Owned by City - | RS-3 RS-3 | 37 HUMBOLDT PARK 37 HUMBOLDT PARK | Unverified Unverified | - |
| 16-11-102-024-0000 | 3836 W OHIO ST | Owned by City - | RS-3 | 37 HUMBOLDT PARK | Unverified | - |
| 16-11-112-049-0000 | 3832 W OHIO ST | Owned by City - | RS-3 | 37 HUMBOLDT PARK | Partially Verified | 3/6/1986 - |
| 16-11-110-012-0000 | 3943 W ONTARIO ST | Owned by City - | RS-3 | 37 HUMBOLDT PARK | Unverified | - |
| 16-09-211-019-0000 | 4907 W HURON ST | Owned by City - | RS-3 | 37 AUSTIN | Unverified | |
| 16-09-221-014-0000 | 4823 W OHIO ST | Owned by City - | RS-3 | 37 AUSTIN | Unverified | - |
| 16-09-228-003-0000 16-02-302-008-0000 | 4953 W FERDINAND ST 3835 W DIVISION ST | Owned by City - | RS-3 | 37 AUSTIN | Unverified | - |
| 16-04-414-028-0000 | 1022 N CICERO AVE | Owned by City - Owned by City - | B3-1 C1-1 | 37 HUMBOLDT PARK 37 AUSTIN | Unverified Unverified | |
| 16-09-230-021-0000 | 4905 W HUBBARD ST | Owned by City - | RS-3 | 37 AUSTIN | Verified | 10/28/2011 - |
| 16-09-124-027-0000 | 5232 W KINZIE ST | Owned by City - | POS-2 | 37 AUSTIN | Partially Verified | 11/17/2000 - |
| 16-04-124-032-0000 | 5426 W POTOMAC AVE | Owned by City - | RS-3 | 37 AUSTIN | Verified | 9/21/2017 - |
| 16-11-302-035-0000 | 3852 W LAKE ST | Owned by City - | PMD 9 | 37 WEST GARFIELD PARK | Unverified | - |
| 16-11-126-026-0000 | 402 N HARDING AVE | Owned by City - | M1-1 | 37 HUMBOLDT PARK | Unverified | - |
| 16-11-129-018-0000 16-11-302-034-0000 | 415 N AVERS AVE 3854 W LAKE ST | Owned by City - Owned by City - | RS-3 PMD 9 | 37 HUMBOLDT PARK 37 WEST GARFIELD PARK | Unverified Unverified | |
| 16-11-300-041-0000 | 351 N PULASKI RD | Owned by City - | PMD 9 | 37 WEST GARFIELD PARK | Verified | 12/16/1998 - |
| 16-03-429-034-0000 | 4116 W CHICAGO AVE | Owned by City - | C3-1 | 37 HUMBOLDT PARK | Unverified | - |
| 16-11-109-007-0000 | 3951 W ERIE ST | Owned by City - | RS-3 | 37 HUMBOLDT PARK | Unverified | - |
| 16-11-127-024-0000 | 403 N HARDING AVE | Owned by City - | RS-3 | 37 HUMBOLDT PARK | Unverified | - |
| 16-11-126-022-0000 | 412 N HARDING AVE | Owned by City - | RS-3 | 37 HUMBOLDT PARK | Unverified | - |
| 16-11-111-022-0000 16-11-112-011-0000 | 656 N SPRINGFIELD AVE 3835 W HURON ST | Owned by City - Owned by City - | RS-3 RS-3 | 37 HUMBOLDT PARK 37 HUMBOLDT PARK | Unverified Unverified | |
| 16-11-100-034-0000 | 716 N HARDING AVE | Owned by City - | RM-5 | 37 HUMBOLDT PARK | Partially Verified | 11/14/1989 - |
| 16-11-102-007-0000 | 739 N SPRINGFIELD AVE | Owned by City - | C1-1 | 37 HUMBOLDT PARK | Verified | 11/21/2000 - |
| 16-11-102-006-0000 | 741 N SPRINGFIELD AVE | Owned by City - | C1-1 | 37 HUMBOLDT PARK | Unverified | |
| 16-11-110-028-0000 | 3942 W OHIO ST | Owned by City - | RS-3 | 37 HUMBOLDT PARK | Partially Verified | 6/29/1979 - |
| 16-11-112-021-0000 | 621 N SPRINGFIELD AVE | Owned by City - | RS-3 | 37 HUMBOLDT PARK | Unverified | |
| 16-00-206-024-0000 | 4952 W HURON ST | Owned by City | BC 3 | 37 ALISTINI | Unverified | _ |
| 16-09-206-024-0000 16-09-220-044-0000 | 4952 W HURON ST 4900 W RACE AVE | Owned by City - Owned by City - | RS-3 RS-3 | 37 AUSTIN 37 AUSTIN | Unverified Unverified | |

6/27/2017

| 16-04-425-028-0000 | 5058 W CHICAGO AVE | Owned by City - | B3-1 | 37 AUSTIN | Unverified | - |
|------------------------------------------------------------------------------------------------------------------------------------------------------------------------------------------------------------------------------------------------------------------------------------------------------------------------------------------------------------------------------------------------------------------------------------------------------------------------------------------------------------------------------------------------------------------------------------------------------------------------------------------------------------------------------------------------------------------------------------------------------------------------------------------------------------------------------------------------------------------------------------------------------------------------------------------------------------------------------------------------------------------------------------------------------------------------------------------------------------------------------------------------------------------------------------------------------------------------------------------------------------------------------------------------------------------------------------------------------------------------------------------------------------------------------------------------------------------------------------------------------------------|--------------------------------------------------------------------------------------------------------------------------------------------------------------------------------------------------------------------------------------------------------------------------------------------------------------------------------------------------------------------------------------------------------------------------------------------------------------------------------------------------------------------------------------------------------------------------------------------------------------------------------------------------------------------------------------------------------------------------------------------------------------------------------------------------------------------------------------------------------------------------------------------------------------------------------------------------------------------------------------------------------------------------------------------------------------------------------------------------------------------------------------------------------------------------------------------------------------------------------------------------------------------------------------------------------------------------------------------------------------------------------------------------------------------------------------------------------------------------------------------------------------------------------------------------------------------------------------------------------------------------------------------------------------------------------------------------------------------------------------------------------------------------------------------------------------------------------------------------------------------------------------------------------------------------------------------------------------------------------------------------------------------------------------------------------------------------------------------------------------------------------|-----------------------------------------------------------------------------------------------------------------------------------------------------------------------------------------------------------------------------------------------------------------------------------------------------------------------------------------------------------------------------------------------------------------------------------------------------------------------------------------------------------------------------------------------------------------------------------------------------------------------------------------------------------------------------------------------------------------------------------------------------------------------------------------------------------------------------------------------------------------------------------------------------------------------------------------------------------------------------------------------------------------------------------------------------------------------------------------------------------------------------------------------------------------------------------------------------------------------------------------------------|------------------------------------------------------------------------------------------------|--------------------------------------------------------------------------------------------------------------------------------------------------------------------------------------------------------------------------------------------------------------------------------------------------------------------------------------------------------------------------------------------------------------------------------------------------------------------------------------------------------------------------------------------------------------------------------------------------------------------------------------------------------------------------------------------------------------------------------------------------------------------------------------------------------------------------------------------------------------------------------------------------------------------------------------------------------------------------------------------------------------------------------------------------------------------------------------------------------------------------------------------------------------------------------------------------------------------------------------------------------------------------------------------------------------------------------------------------------------------------------------------------------------------------------------------------------------------------------------------------------------------------------------------------------------------------------------------------------------------------------------------------------------------------------------------------------------------------------------------------------------------------------------------------------------------------------------------------------------------------------------------------------------------------------------------------------------------------------------------------------------------------------------------------------------------------------------------------------------------------------|---------------------------------------------------------------------------------------------------------------------------------------------------------------------------------------------------------------------------------------------------------------------------------------------------------------------------------------------------------------------------------------------------------------------------------------------------------------------------------------------------------------------------------------------------------------------------------------------------------------------------------------------------------------------------------------------------------------------------------------------------------------------------------------------------------------------------------------------------------------------------------------------------------------------------------------------------------------------------------------------------------------------------------------------------------------------------------------------------------------------------------------------------------------------------------------------------------------------------------------------------------------------------------------------------------------------------------------------------------------------------------------------------------------------------------------------------------------------------------------------------------------------------------------------------------------------------------------------------------------------------------------------------------------------------------------------------------------------------------------------------------------------------------------------------------------------------------------------------------------------------------------------------------------------------------------------------------------------------------------------|-----------------------------------------------------------------------------------------------------------------------------------------------------------------------------------------------|
| 16-09-214-005-0000 | 4945 W ERIE ST | Owned by City - | RS-3 | 37 AUSTIN | Verified | 6/19/1997 - |
| 16-11-302-036-0000 | 3850 W LAKE ST | Owned by City - Owned by City - | PMD 9 | 37 WEST GARFIELD PARK | Unverified Unverified | |
| 16-11-120-032-0000 16-11-300-028-0000 | 3856 W FERDINAND ST 346 N HARDING AVE | Owned by City - Owned by City - | RS-3 PMD 9 | 37 HUMBOLDT PARK 37 WEST GARFIELD PARK | Verified | 12/4/1998 - |
| 16-11-109-008-0000 | 3949 W ERIE ST | Owned by City - | RS-3 | 37 HUMBOLDT PARK | Unverified | 12/4/1996 |
| 16-11-127-043-0000 | 412 N SPRINGFIELD AVE | Owned by City - | RS-3 | 37 HUMBOLDT PARK | Unverified | _ |
| 16-11-129-013-0000 | 425 N AVERS AVE | Owned by City - | RS-3 | 37 HUMBOLDT PARK | Unverified | _ |
| 16-11-128-005-0000 | 3849 W FERDINAND ST | Owned by City - | RS-3 | 37 HUMBOLDT PARK | Unverified | |
| 16-11-120-034-0000 | 3852 W FERDINAND ST | Owned by City - | RS-3 | 37 HUMBOLDT PARK | Unverified | - |
| 16-11-120-030-0000 | 516 N AVERS AVE | Owned by City - | RS-3 | 37 HUMBOLDT PARK | Unverified | - |
| 16-11-112-004-0000 | 3851 W HURON ST | Owned by City - | RS-3 | 37 HUMBOLDT PARK | Unverified | - |
| 16-11-100-037-0000 | 710 N HARDING AVE | Owned by City - | RS-3 | 37 HUMBOLDT PARK | Unverified | - |
| 16-11-101-042-0000 | 3908 W HURON ST 3963 W ERIE ST | Owned by City - Owned by City - | RS-3 RS-3 | 37 HUMBOLDT PARK | Unverified | - |
| 16-11-109-001-0000 16-11-112-046-0000 | 3840 W OHIO ST | Owned by City - Owned by City - | RS-3 | 37 HUMBOLDT PARK 37 HUMBOLDT PARK | Unverified Partially Verified | 2/21/1985 - |
| 16-11-110-016-0000 | 3960 W ONTARIO ST | Owned by City - | RS-3 | 37 HUMBOLDT PARK | Partially Verified | 4/23/1987 - |
| 16-09-124-031-0000 | 5220 W KINZIE ST | Owned by City - | POS-2 | 37 AUSTIN | Verified | 9/23/1997 - |
| 16-02-327-009-0000 | 835 N SPRINGFIELD AVE | Owned by City - | RS-3 | 37 HUMBOLDT PARK | Unverified | - |
| 16-02-327-044-0000 | 3854 W CHICAGO AVE | Owned by City - | B3-1 | 37 HUMBOLDT PARK | Verified | 12/27/2000 - |
| 16-09-212-042-0000 | 641 N LAMON AVE | Owned by City - | RS-3 | 37 AUSTIN | Unverified | - |
| 16-02-311-021-0000 | 1054 N AVERS AVE | Owned by City - | RS-3 | 37 HUMBOLDT PARK | Unverified | - |
| 13-33-408-036-0000 | 5148 W BLOOMINGDALE AVE | Owned by City - | RS-3 | 37 AUSTIN | Partially Verified | 10/9/1998 - |
| 16-11-302-027-0000 | 324 N AVERS AVE | Owned by City - | RS-3 PMD 9 | 37 WEST GARFIELD PARK | Unverified Verified | 12/16/1009 |
| 16-11-300-001-0000 16-11-112-013-0000 | 379 N PULASKI RD 641 N SPRINGFIELD AVE | Owned by City - Owned by City - | RS-3 | 37 WEST GARFIELD PARK 37 HUMBOLDT PARK | Unverified | 12/16/1998 - |
| 16-11-304-001-0000 | 345 N AVERS AVE | Owned by City - | RS-3 | 37 WEST GARFIELD PARK | Verified | 6/28/1976 - |
| 16-11-300-024-0000 | 346 N HARDING AVE | Owned by City - | PMD 9 | 37 WEST GARFIELD PARK | Verified | 10/7/1998 - |
| 16-11-300-025-0000 | 346 N HARDING AVE | Owned by City - | PMD 9 | 37 WEST GARFIELD PARK | Verified | 8/2/7786 - |
| 16-11-300-040-0000 | 367 N PULASKI RD | Owned by City - | PMD 9 | 37 WEST GARFIELD PARK | Verified | 12/16/1998 - |
| 16-11-303-007-0000 | 373 N AVERS AVE | Owned by City - | RS-3 | 37 WEST GARFIELD PARK | Unverified | |
| 16-11-109-006-0000 | 3953 W ERIE ST | Owned by City - | RS-3 | 37 HUMBOLDT PARK | Verified | 3/12/1998 - |
| 16-11-108-017-0000 | 3958 W ERIE ST | Owned by City - | RS-3 | 37 HUMBOLDT PARK | Unverified | |
| 16-11-303-021-0000 16-11-127-045-0000 | 378 N HAMLIN AVE 408 N SPRINGFIELD AVE | Owned by City - Owned by City - | RM-5 RS-3 | 37 WEST GARFIELD PARK 37 HUMBOLDT PARK | Partially Verified Unverified | 2/18/1986 - |
| 16-11-127-045-0000 | 409 N HARDING AVE | Owned by City - | RS-3 | 37 HUMBOLDT PARK | Partially Verified | 11/17/2000 - |
| 16-11-127-013-0000 | 429 N HARDING AVE | Owned by City - | RS-3 | 37 HUMBOLDT PARK | Unverified | |
| 16-11-128-033-0000 | 434 N AVERS AVE | Owned by City - | RS-3 | 37 HUMBOLDT PARK | Unverified | - |
| 16-11-120-033-0000 | 3854 W FERDINAND ST | Owned by City - | RS-3 | 37 HUMBOLDT PARK | Unverified | - |
| 16-11-100-026-0000 | 740 N HARDING AVE | Owned by City - | RS-3 | 37 HUMBOLDT PARK | Verified | 5/14/2001 - |
| 16-11-111-042-0000 | 600 N SPRINGFIELD AVE | Owned by City - | RS-3 | 37 HUMBOLDT PARK | Partially Verified | 1/31/1975 - |
| 16-11-111-041-0000 | 602 N SPRINGFIELD AVE | Owned by City - | RS-3 | 37 HUMBOLDT PARK | Unverified | |
| 16-11-110-006-0000 16-11-110-007-0000 | 3955 W ONTARIO ST 3953 W ONTARIO ST | Owned by City - Owned by City - | RS-3 RS-3 | 37 HUMBOLDT PARK 37 HUMBOLDT PARK | Verified Unverified | 2/23/1995 - |
| 16-09-124-025-0000 | 5236 W KINZIE ST | Owned by City - | POS-2 | 37 AUSTIN | Partially Verified | 5/1/2003 - |
| 16-02-325-033-0000 | 820 N HARDING AVE | Owned by City - | RS-3 | 37 HUMBOLDT PARK | Unverified | -,-, |
| 16-09-207-031-0000 | 4816 W HURON ST | Owned by City - | RS-3 | 37 AUSTIN | Unverified | - |
| 16-09-304-009-0000 | 339 N LOREL AVE | Owned by City - | RS-3 | 37 AUSTIN | Unverified | - |
| 16-09-305-024-0000 | 300 N LATROBE AVE | Owned by City - | RS-3 | 37 AUSTIN | Unverified | - |
| 16-04-414-027-0000 | 1024 N CICERO AVE | Owned by City - | C1-1 RS-3 | 37 AUSTIN 37 AUSTIN | Unverified | - |
| 16-04-414-037-0000 | 4852 W AUGUSTA BLVD | Owned by City - | | | Unverified | • |
| 16-09-124-023-0000 | 52/12 W KINIZIE ST | | | | | 5/1/2003 - |
| 16-09-124-023-0000 16-11-127-048-0000 | 5242 W KINZIE ST 402 N SPRINGEIELD AVE | Owned by City - | POS-2 | 37 AUSTIN | Partially Verified | 5/1/2003 - |
| 16-09-124-023-0000 16-11-127-048-0000 16-03-429-031-0000 | 5242 W KINZIE ST 402 N SPRINGFIELD AVE 4124 W CHICAGO AVE | Owned by City - Owned by City - | | | | 5/1/2003 - |
| 16-11-127-048-0000 | 402 N SPRINGFIELD AVE | Owned by City - | POS-2 RS-3 | 37 AUSTIN 37 HUMBOLDT PARK | Partially Verified Unverified | |
| 16-11-127-048-0000 16-03-429-031-0000 16-11-300-029-0000 16-11-302-009-0000 | 402 N SPRINGFIELD AVE 4124 W CHICAGO AVE 346 N HARDING AVE 370 N AVERS AVE | Owned by City - | POS-2 RS-3 C3-1 PMD 9 RS-3 | 37 AUSTIN 37 HUMBOLDT PARK 37 HUMBOLDT PARK 37 WEST GARFIELD PARK 37 WEST GARFIELD PARK | Partially Verified Unverified Unverified Verified Unverified | - - |
| 16-11-127-048-0000 16-03-429-031-0000 16-11-300-029-0000 16-11-302-009-0000 16-11-303-006-0000 | 402 N SPRINGFIELD AVE 4124 W CHICAGO AVE 346 N HARDING AVE 370 N AVERS AVE 375 N AVERS AVE | Owned by City - | POS-2 RS-3 C3-1 PMD 9 RS-3 RS-3 | 37 AUSTIN 37 HUMBOLDT PARK 37 HUMBOLDT PARK 37 WEST GARFIELD PARK 37 WEST GARFIELD PARK 37 WEST GARFIELD PARK | Partially Verified Unverified Unverified Verified Unverified Unverified | - - 12/1/1998 - - |
| 16-11-127-048-0000 16-03-429-031-0000 16-11-300-029-0000 16-11-302-009-0000 16-11-303-006-0000 16-11-109-015-0000 | 402 N SPRINGFIELD AVE 4124 W CHICAGO AVE 346 N HARDING AVE 370 N AVERS AVE 375 N AVERS AVE 3935 W ERIE ST | Owned by City - | POS-2 RS-3 C3-1 PMD 9 RS-3 RS-3 | 37 AUSTIN 37 HUMBOLDT PARK 37 HUMBOLDT PARK 37 WEST GARFIELD PARK 37 WEST GARFIELD PARK 37 WEST GARFIELD PARK 37 HUMBOLDT PARK | Partially Verified Unverified Unverified Verified Unverified Unverified Unverified | - - |
| 16-11-127-048-0000 16-03-429-031-0000 16-11-300-029-0000 16-11-302-009-0000 16-11-303-006-0000 16-11-108-015-0000 | 402 N SPRINGFIELD AVE 4124 W CHICAGO AVE 346 N HARDING AVE 370 N AVERS AVE 375 N AVERS AVE 3935 W ERIE ST 3962 W ERIE ST | Owned by City - | POS-2 RS-3 C3-1 PMD 9 RS-3 RS-3 RS-3 | 37 AUSTIN 37 HUMBOLDT PARK 37 HUMBOLDT PARK 37 WEST GARFIELD PARK 37 WEST GARFIELD PARK 37 WEST GARFIELD PARK 37 HUMBOLDT PARK 37 HUMBOLDT PARK | Partially Verified Unverified Unverified Verified Unverified Unverified Unverified Unverified | - - 12/1/1998 - - |
| 16-11-127-048-0000 16-03-429-031-0000 16-11-300-029-0000 16-11-303-009-0000 16-11-303-006-0000 16-11-108-015-0000 16-11-108-015-0000 16-11-108-016-0000 | 402 N SPRINGFIELD AVE 4124 W CHICAGO AVE 346 N HARDING AVE 370 N AVERS AVE 375 N AVERS AVE 3935 W ERIE ST | Owned by City - | POS-2 RS-3 C3-1 PMD 9 RS-3 RS-3 RS-3 RS-3 | 37 AUSTIN 37 HUMBOLDT PARK 37 HUMBOLDT PARK 37 WEST GARFIELD PARK 37 WEST GARFIELD PARK 37 WEST GARFIELD PARK 37 HUMBOLDT PARK | Partially Verified Unverified Unverified Verified Unverified Unverified Unverified Unverified Unverified | 12/1/1998 - |
| 16-11-127-048-0000 16-03-429-031-0000 16-11-300-029-0000 16-11-302-009-0000 16-11-303-006-0000 16-11-108-015-0000 | 402 N SPRINGFIELD AVE 4124 W CHICAGO AVE 346 N HARDING AVE 370 N AVERS AVE 375 N AVERS AVE 3935 W ERIE ST 3962 W ERIE ST 3960 W ERIE ST | Owned by City - | POS-2 RS-3 C3-1 PMD 9 RS-3 RS-3 RS-3 | 37 AUSTIN 37 HUMBOLDT PARK 37 HUMBOLDT PARK 37 WEST GARFIELD PARK 37 WEST GARFIELD PARK 37 WEST GARFIELD PARK 37 HUMBOLDT PARK 37 HUMBOLDT PARK 37 HUMBOLDT PARK | Partially Verified Unverified Unverified Verified Unverified Unverified Unverified Unverified | 12/1/1998 - |
| 16-11-127-048-0000 16-03-429-031-0000 16-11-300-029-0000 16-11-302-009-0000 16-11-303-006-0000 16-11-108-015-0000 16-11-108-016-0000 16-11-127-025-0000 | 402 N SPRINGFIELD AVE 4124 W CHICAGO AVE 346 N HARDING AVE 370 N AVERS AVE 375 N AVERS AVE 3935 W ERIE ST 3962 W ERIE ST 3960 W ERIE ST 401 N HARDING AVE | Owned by City | POS-2 RS-3 C3-1 PMD 9 RS-3 RS-3 RS-3 RS-3 RS-3 RS-3 | 37 AUSTIN 37 HUMBOLDT PARK 37 HUMBOLDT PARK 37 WEST GARFIELD PARK 37 WEST GARFIELD PARK 37 WEST GARFIELD PARK 37 HUMBOLDT PARK | Partially Verified Unverified Unverified Verified Unverified Unverified Unverified Unverified Unverified Unverified Unverified Unverified | 12/1/1998 - |
| 16-11-127-048-0000 16-03-429-031-0000 16-11-302-099-0000 16-11-302-009-0000 16-11-302-009-0000 16-11-108-015-0000 16-11-108-015-0000 16-11-127-025-0000 16-11-127-025-0000 16-11-127-047-0000 16-11-127-047-0000 16-11-127-019-0000 | 402 N SPRINGFIELD AVE 4124 W CHICAGO AVE 346 N HARDING AVE 370 N AVERS AVE 375 N AVERS AVE 3935 W ERIE ST 3962 W ERIE ST 3960 W ERIE ST 401 N HARDING AVE 404 N SPRINGFIELD AVE 410 N SPRINGFIELD AVE 417 N HARDING AVE | Owned by City | POS-2 RS-3 C3-1 PMD 9 RS-3 RS-3 RS-3 RS-3 RS-3 RS-3 RS-3 RS-3 | 37 AUSTIN 37 HUMBOLDT PARK 37 HUMBOLDT PARK 37 WEST GARFIELD PARK 37 WEST GARFIELD PARK 37 WEST GARFIELD PARK 37 HUMBOLDT PARK | Partially Verified Unverified Unverified Verified Verified Unverified | 12/1/1998 - |
| 16-11-127-048-0000 16-03-429-031-0000 16-11-300-029-0000 16-11-303-006-0000 16-11-303-006-0000 16-11-108-015-0000 16-11-108-015-0000 16-11-127-025-0000 16-11-127-047-0000 16-11-127-047-0000 16-11-127-044-0000 16-11-127-019-0000 16-11-127-019-0000 | 402 N SPRINGFIELD AVE 4124 W CHICAGO AVE 346 N HARDING AVE 370 N AVERS AVE 375 N AVERS AVE 375 N AVERS AVE 3935 W ERIE ST 3960 W ERIE ST 3960 W ERIE ST 401 N HARDING AVE 404 N SPRINGFIELD AVE 410 N SPRINGFIELD AVE 417 N HARDING AVE 436 N HARDING AVE | Owned by City - | POS-2 RS-3 C3-1 PMD 9 RS-3 RS-3 RS-3 RS-3 RS-3 RS-3 RS-3 RS-3 | 37 AUSTIN 37 HUMBOLDT PARK 37 HUMBOLDT PARK 37 WEST GARFIELD PARK 37 WEST GARFIELD PARK 37 WEST GARFIELD PARK 37 HUMBOLDT PARK | Partially Verified Unverified Unverified Verified Unverified | 12/1/1998 - |
| 16-11-127-048-0000 16-03-429-031-0000 16-11-300-029-0000 16-11-303-006-0000 16-11-303-006-0000 16-11-18-015-0000 16-11-108-015-0000 16-11-127-025-0000 16-11-127-047-0000 16-11-127-047-0000 16-11-127-047-0000 16-11-127-047-0000 16-11-129-032-0000 16-11-129-031-0000 | 402 N SPRINGFIELD AVE 4124 W CHICAGO AVE 346 N HARDING AVE 370 N AVERS AVE 375 N AVERS AVE 3935 W ERIE ST 3962 W ERIE ST 3960 W ERIE ST 401 N HARDING AVE 404 N SPRINGFIELD AVE 410 N SPRINGFIELD AVE 417 N HARDING AVE 436 N HAMLIN AVE 461 N AVERS AVE | Owned by City - | POS-2 RS-3 C3-1 PMD 9 RS-3 RS-3 RS-3 RS-3 RS-3 RS-3 RS-3 RS-3 | 37 AUSTIN 37 HUMBOLDT PARK 37 HUMBOLDT PARK 37 WEST GARFIELD PARK 37 WEST GARFIELD PARK 37 WEST GARRIELD PARK 37 HUMBOLDT PARK | Partially Verified Unverified Unverified Verified Verified Unverified | 12/1/1998 - |
| 16-11-127-048-0000 16-03-429-031-0000 16-11-302-099-0000 16-11-302-099-0000 16-11-302-099-0000 16-11-108-015-0000 16-11-108-015-0000 16-11-127-025-0000 16-11-127-047-0000 16-11-127-047-0000 16-11-127-019-0000 16-11-127-019-0000 16-11-129-019-0000 16-11-129-019-0000 16-11-129-019-0000 | 402 N SPRINGFIELD AVE 4124 W CHICAGO AVE 346 N HARDING AVE 370 N AVERS AVE 375 N AVERS AVE 3935 W ERIE ST 3962 W ERIE ST 3960 W ERIE ST 401 N HARDING AVE 404 N SPRINGFIELD AVE 410 N SPRINGFIELD AVE 417 N HARDING AVE 436 N HAMLIN AVE 458 N HAMLIN AVE 458 N HAMLIN AVE | Owned by City | POS-2 RS-3 C3-1 PMD 9 RS-3 RS-3 RS-3 RS-3 RS-3 RS-3 RS-3 RS-3 | 37 AUSTIN 37 HUMBOLDT PARK 37 HUMBOLDT PARK 37 WEST GARFIELD PARK 37 WEST GARFIELD PARK 37 WEST GARFIELD PARK 37 HUMBOLDT PARK | Partially Verified Unverified Verified Verified Verified Unverified | 12/1/1998 - |
| 16-11-127-048-0000 16-03-429-031-0000 16-11-300-029-0000 16-11-303-006-0000 16-11-303-006-0000 16-11-1303-006-0000 16-11-108-015-0000 16-11-108-016-0000 16-11-127-047-0000 16-11-127-047-0000 16-11-127-044-0000 16-11-129-0000 16-11-129-0000 16-11-129-00000 16-11-129-001-00000 16-11-129-001-00000 16-11-129-001-00000 16-11-129-001-00000 | 402 N SPRINGFIELD AVE 4124 W CHICAGO AVE 346 N HARDING AVE 370 N AVERS AVE 375 N AVERS AVE 375 N AVERS AVE 3935 W ERIE ST 3960 W ERIE ST 3960 W ERIE ST 401 N HARDING AVE 404 N SPRINGFIELD AVE 410 N SPRINGFIELD AVE 417 N HARDING AVE 436 N HARDING AVE 436 N HARDING AVE 458 N HARDING AVE 458 N HARMIN AVE 518 N AVERS AVE | Owned by City | POS-2 RS-3 C3-1 PMD 9 RS-3 RS-3 RS-3 RS-3 RS-3 RS-3 RS-3 RS-3 | 37 AUSTIN 37 HUMBOLDT PARK 37 HUMBOLDT PARK 37 WEST GARFIELD PARK 37 WEST GARFIELD PARK 37 WEST GARFIELD PARK 37 HUMBOLDT PARK | Partially Verified Unverified Verified Verified Unverified | 12/1/1998 |
| 16-11-127-048-0000 16-03-429-031-0000 16-11-300-029-0000 16-11-303-006-0000 16-11-303-006-0000 16-11-108-015-0000 16-11-108-015-0000 16-11-127-027-0000 16-11-127-047-0000 16-11-127-047-0000 16-11-127-019-0000 16-11-129-01 | 402 N SPRINGFIELD AVE 4124 W CHICAGO AVE 346 N HARDING AVE 370 N AVERS AVE 375 N AVERS AVE 3935 W ERIE ST 3962 W ERIE ST 3960 W ERIE ST 401 N HARDING AVE 404 N SPRINGFIELD AVE 410 N SPRINGFIELD AVE 417 N HARDING AVE 436 N HAMLIN AVE 458 N HAMLIN AVE 458 N HAMLIN AVE | Owned by City - | POS-2 RS-3 C3-1 PMD 9 RS-3 RS-3 RS-3 RS-3 RS-3 RS-3 RS-3 RS-3 | 37 AUSTIN 37 HUMBOLDT PARK 37 HUMBOLDT PARK 37 WEST GARFIELD PARK 37 WEST GARFIELD PARK 37 WEST GARRIELD PARK 37 HUMBOLDT PARK | Partially Verified Unverified Verified Verified Verified Unverified | 12/1/1998 - |
| 16-11-127-048-0000 16-03-429-031-0000 16-11-300-029-0000 16-11-303-006-0000 16-11-303-006-0000 16-11-1303-006-0000 16-11-108-015-0000 16-11-108-016-0000 16-11-127-047-0000 16-11-127-047-0000 16-11-127-044-0000 16-11-129-0000 16-11-129-0000 16-11-129-00000 16-11-129-001-00000 16-11-129-001-00000 16-11-129-001-00000 16-11-129-001-00000 | 402 N SPRINGFIELD AVE 4124 W CHICAGO AVE 346 N HARDING AVE 370 N AVERS AVE 375 N AVERS AVE 3935 W ERIE ST 3962 W ERIE ST 3960 W ERIE ST 401 N HARDING AVE 404 N SPRINGFIELD AVE 410 N SPRINGFIELD AVE 417 N HARDING AVE 426 N HARDING AVE 436 N HARDING AVE 458 N HARDING AVE | Owned by City | POS-2 RS-3 C3-1 PMD 9 RS-3 RS-3 RS-3 RS-3 RS-3 RS-3 RS-3 RS-3 | 37 AUSTIN 37 HUMBOLDT PARK 37 HUMBOLDT PARK 37 WEST GARFIELD PARK 37 WEST GARFIELD PARK 37 WEST GARFIELD PARK 37 HUMBOLDT PARK | Partially Verified Unverified Unverified Verified Verified Unverified | 12/1/1998 |
| 16-11-127-048-0000 16-03-429-031-0000 16-11-300-029-0000 16-11-302-009-0000 16-11-302-009-0000 16-11-108-015-0000 16-11-108-015-0000 16-11-127-025-0000 16-11-127-025-0000 16-11-127-047-0000 16-11-127-049-0000 16-11-129-032-0000 16-11-129-0000 16-11-129-0000 16-11-129-0000 16-11-129-0000 16-11-109-0000 16-11-109-00000 16-11-109-00000 16-11-101-00000 16-11-101-000000 16-11-101-0000000000 | 402 N SPRINGFIELD AVE 4124 W CHICAGO AVE 336 N HARDING AVE 370 N AVERS AVE 375 N AVERS AVE 3935 W ERIE ST 3962 W ERIE ST 3960 W ERIE ST 401 N HARDING AVE 404 N SPRINGFIELD AVE 410 N SPRINGFIELD AVE 410 N SPRINGFIELD AVE 417 N HARDING AVE 436 N HAMLIN AVE 436 N HAMLIN AVE 458 N HAMLIN AVE 518 N AVERS AVE 3918 W HURON ST 3910 W HURON ST | Owned by City | POS-2 RS-3 C3-1 PMD 9 RS-3 RS-3 RS-3 RS-3 RS-3 RS-3 RS-3 RS-3 | 37 AUSTIN 37 HUMBOLDT PARK 37 HUMBOLDT PARK 37 WEST GARFIELD PARK 37 WEST GARFIELD PARK 37 WEST GARFIELD PARK 37 HUMBOLDT PARK | Partially Verified Unverified Verified Verified Verified Unverified | 12/1/1998 - |
| 16-11-127-048-0000 16-03-429-031-0000 16-11-300-029-0000 16-11-302-009-0000 16-11-302-009-0000 16-11-108-015-0000 16-11-108-015-0000 16-11-127-025-0000 16-11-127-025-0000 16-11-127-047-0000 16-11-127-047-0000 16-11-127-019-0000 16-11-129-032-0000 16-11-129-024-0000 16-11-129-024-0000 16-11-120-019-0000 16-11-110-018-0000 16-11-110-018-0000 16-11-110-018-0000 16-11-110-018-0000 16-11-110-018-0000 16-11-110-018-0000 16-11-110-018-0000 16-11-110-018-0000 | 402 N SPRINGFIELD AVE 4124 W CHICAGO AVE 336 N HARDING AVE 370 N AVERS AVE 375 N AVERS AVE 3935 W ERIE ST 3962 W ERIE ST 3960 W ERIE ST 401 N HARDING AVE 404 N SPRINGFIELD AVE 410 N SPRINGFIELD AVE 410 N SPRINGFIELD AVE 417 N HARDING AVE 436 N HAMLIN AVE 436 N HAMLIN AVE 4518 N AVERS AVE 3918 W HURON ST 3910 W HURON ST 3844 W OHIO ST 3947 W ONTARIO ST | Owned by City | POS-2 RS-3 C3-1 PMD 9 RS-3 RS-3 RS-3 RS-3 RS-3 RS-3 RS-3 RS-3 | 37 AUSTIN 37 HUMBOLDT PARK 37 HUMBOLDT PARK 37 WEST GARFIELD PARK 37 WEST GARFIELD PARK 37 WEST GARFIELD PARK 37 HUMBOLDT PARK | Partially Verified Unverified Verified Verified Verified Unverified | 12/1/1998 |
| 16-11-127-048-0000 16-03-429-031-0000 16-11-300-029-0000 16-11-303-006-0000 16-11-303-006-0000 16-11-1303-006-0000 16-11-108-015-0000 16-11-108-016-0000 16-11-127-047-0000 16-11-127-047-0000 16-11-127-044-0000 16-11-129-010-0000 16-11-129-010-0000 16-11-129-010-0000 16-11-101-041-0000 16-11-1101-041-0000 16-11-1101-041-0000 16-11-1101-041-0000 16-11-1101-0000 16-11-1101-0000 16-11-1100000 16-11-1100000 16-11-110-0000 16-11-110-0000 | 402 N SPRINGFIELD AVE 4124 W CHICAGO AVE 336 N HARDING AVE 370 N AVERS AVE 375 N AVERS AVE 375 N AVERS AVE 3935 W ERIE ST 3960 W ERIE ST 3960 W ERIE ST 401 N HARDING AVE 404 N SPRINGFIELD AVE 410 N SPRINGFIELD AVE 417 N HARDING AVE 436 N HAMLIN AVE 451 N AVERS AVE 458 N HAMLIN AVE 518 N AVERS AVE 3918 W HURON ST 3907 W ONTARIO ST 3947 W ONTARIO ST 3937 W ONTARIO ST 3937 W ONTARIO ST 3916 N HARDING AVE | Owned by City | POS-2 RS-3 C3-1 PMD 9 RS-3 RS-3 RS-3 RS-3 RS-3 RS-3 RS-3 RS-3 | 37 AUSTIN 37 HUMBOLDT PARK 37 HUMBOLDT PARK 37 WEST GARFIELD PARK 37 WEST GARFIELD PARK 37 WEST GARFIELD PARK 37 HUMBOLDT PARK | Partially Verified Unverified Unverified Verified Unverified | 12/1/1998 |
| 16-11-127-048-0000 16-03-429-031-0000 16-13-300-029-0000 16-11-302-009-0000 16-11-302-009-0000 16-11-108-015-0000 16-11-108-015-0000 16-11-127-025-0000 16-11-127-025-0000 16-11-127-044-0000 16-11-127-019-0000 16-11-127-019-0000 16-11-129-032-0000 16-11-129-032-0000 16-11-129-032-0000 16-11-139-032-0000 16-11-1101-041-0000 16-11-1101-041-0000 16-11-110-010-0000 16-11-110-010-0000 16-11-110-010-0000 16-11-110-010-0000 16-11-110-010-0000 16-03-202-014-0000 16-03-202-014-0000 | 402 N SPRINGFIELD AVE 4124 W CHICAGO AVE 336 N HARDING AVE 370 N AVERS AVE 375 N AVERS AVE 3935 W ERIE ST 3962 W ERIE ST 3960 W ERIE ST 401 N HARDING AVE 404 N SPRINGFIELD AVE 410 N SPRINGFIELD AVE 417 N HARDING AVE 436 N HAMLIN AVE 451 N AVERS AVE 458 N HAMLIN AVE 518 N AVERS AVE 3918 W HURON ST 3910 W HURON ST 3947 W ONTARIO ST 3937 W ONTARIO ST | Owned by City | POS-2 RS-3 C3-1 PMD 9 RS-3 RS-3 RS-3 RS-3 RS-3 RS-3 RS-3 RS-3 | 37 AUSTIN 37 HUMBOLDT PARK 37 HUMBOLDT PARK 37 WEST GARFIELD PARK 37 WEST GARFIELD PARK 37 WEST GARFIELD PARK 37 HUMBOLDT PARK | Partially Verified Unverified Verified Verified Verified Unverified | 12/1/1998 - |
| 16-11-127-048-0000 16-03-429-031-0000 16-11-300-029-0000 16-11-302-009-0000 16-11-302-009-0000 16-11-302-009-0000 16-11-108-015-0000 16-11-108-015-0000 16-11-127-025-0000 16-11-127-025-0000 16-11-127-047-0000 16-11-127-019-0000 16-11-129-032-0000 16-11-129-032-0000 16-11-129-00000 16-11-139-024-0000 16-11-130-0000 16-11-110-010000 16-11-110-010000 16-11-110-010000 16-11-110-010000 16-11-110-010000 16-11-110-010000 16-11-110-010000 16-11-110-010000 16-11-110-010000 16-11-110-010000 16-11-110-010000 16-11-110-010000 16-09-020-010-0000 16-09-020-010-0000 16-09-020-010-0000 16-09-020-010-0000 16-09-020-010-0000 16-09-020-010-0000 | 402 N SPRINGFIELD AVE 4124 W CHICAGO AVE 336 N HARDING AVE 370 N AVERS AVE 375 N AVERS AVE 3935 W ERIE ST 3962 W ERIE ST 3960 W ERIE ST 401 N HARDING AVE 404 N SPRINGFIELD AVE 410 N SPRINGFIELD AVE 410 N SPRINGFIELD AVE 410 N SPRINGFIELD AVE 417 N HARDING AVE 436 N HAMLIN AVE 436 N HAMLIN AVE 4518 N AVERS AVE 3918 W HURON ST 3910 W HURON ST 3844 W OHIO ST 3937 W ONTARIO ST 916 N HARDING AVE 5025 W CHICAGO AVE 4946 W OHIO ST | Owned by City | POS-2 RS-3 C3-1 PMD 9 RS-3 RS-3 RS-3 RS-3 RS-3 RS-3 RS-3 RS-3 | 37 AUSTIN 37 HUMBOLDT PARK 37 HUMBOLDT PARK 37 WEST GARFIELD PARK 37 WEST GARFIELD PARK 37 WEST GARFIELD PARK 38 HUMBOLDT PARK 37 HUMBOLDT PARK | Partially Verified Unverified Verified Verified Verified Unverified | 12/1/1998 |
| 16-11-127-048-0000 16-03-429-031-0000 16-11-300-029-0000 16-11-303-006-0000 16-11-303-006-0000 16-11-303-006-0000 16-11-108-015-0000 16-11-108-016-0000 16-11-127-047-0000 16-11-127-047-0000 16-11-127-044-0000 16-11-129-0000 16-11-129-0000 16-11-129-00000 16-11-120-010-0000 16-11-101-010-0000 16-11-101-010-0000 16-11-1101-010-0000 16-11-1101-010-0000 16-11-1101-010-0000 16-11-1101-0000 16-11-1101-0000 16-02-317-040-0000 16-09-302-014-0000 16-09-302-014-0000 16-09-304-008-0000 | 402 N SPRINGFIELD AVE 4124 W CHICAGO AVE 336 N HARDING AVE 370 N AVERS AVE 375 N AVERS AVE 375 N AVERS AVE 3935 W ERIE ST 3960 W ERIE ST 3960 W ERIE ST 401 N HARDING AVE 404 N SPRINGFIELD AVE 410 N SPRINGFIELD AVE 410 N SPRINGFIELD AVE 417 N HARDING AVE 436 N HAMLIN AVE 451 N AVERS AVE 458 N HAMLIN AVE 518 N AVERS AVE 3918 W HURON ST 3910 W HURON ST 3947 W ONTARIO ST 3947 W ONTARIO ST 3947 W ONTARIO ST 3955 W CHICAGO AVE 4946 W OHIO ST 344 N LOCKWOOD AVE | Owned by City | POS-2 RS-3 C3-1 PMD 9 RS-3 RS-3 RS-3 RS-3 RS-3 RS-3 RS-3 RS-3 | 37 AUSTIN 37 HUMBOLDT PARK 37 HUMBOLDT PARK 37 WEST GARFIELD PARK 38 WEST GARFIELD PARK 37 WEST GARFIELD PARK 37 HUMBOLDT PARK 37 AUSTIN 37 AUSTIN | Partially Verified Unverified Verified Verified Verified Unverified Verified Verified Verified | 12/1/1998 - |
| 16-11-127-048-0000 16-03-429-031-0000 16-11-302-009-0000 16-11-302-009-0000 16-11-302-009-0000 16-11-108-015-0000 16-11-108-015-0000 16-11-127-025-0000 16-11-127-025-0000 16-11-127-044-0000 16-11-127-019-0000 16-11-127-019-0000 16-11-129-010-0000 16-11-129-010-0000 16-11-120-029-0000 16-11-120-010-0000 16-11-110-010-0000 16-11-110-010-0000 16-11-110-010-0000 16-02-311-040-0000 16-09-202-014-0000 16-09-202-014-0000 16-09-202-014-0000 16-09-202-014-0000 16-09-202-014-0000 16-09-203-004-0000 16-09-203-004-0000 16-09-203-004-0000 16-09-203-004-0000 16-09-203-004-0000 | 402 N SPRINGFIELD AVE 4124 W CHICAGO AVE 336 N HARDING AVE 370 N AVERS AVE 375 N AVERS AVE 3935 W ERIE ST 3962 W ERIE ST 3960 W ERIE ST 401 N HARDING AVE 404 N SPRINGFIELD AVE 410 N SPRINGFIELD AVE 417 N HARDING AVE 436 N HAMLIN AVE 436 N HAMLIN AVE 451 N AVERS AVE 458 N HAMLIN AVE 518 N AVERS AVE 3918 W HURON ST 3910 W HURON ST 3947 W ONTARIO ST 3937 W ONTARIO ST 3937 W ONTARIO ST 3937 W ONTARIO ST 3937 W ONTARIO ST 3948 W OHO ST 344 N HOCKWOOD AVE 4946 W OHO ST 344 N LOCKWOOD AVE 1000 N AVERS AVE | Owned by City | POS-2 RS-3 C3-1 PMD 9 RS-3 RS-3 RS-3 RS-3 RS-3 RS-3 RS-3 RS-3 | 37 AUSTIN 37 HUMBOLDT PARK 37 HUMBOLDT PARK 37 WEST GARFIELD PARK 37 WEST GARFIELD PARK 38 WEST GARFIELD PARK 39 HUMBOLDT PARK 37 AUSTIN 37 AUSTIN 37 AUSTIN 37 HUMBOLDT PARK | Partially Verified Unverified Verified Verified Verified Unverified Verified Verified Verified Unverified | 12/1/1998 |
| 16-11-127-048-0000 16-03-429-031-0000 16-11-300-029-0000 16-11-303-006-0000 16-11-303-006-0000 16-11-303-006-0000 16-11-108-015-0000 16-11-108-016-0000 16-11-127-047-0000 16-11-127-047-0000 16-11-127-044-0000 16-11-129-0000 16-11-129-0000 16-11-129-00000 16-11-120-010-0000 16-11-101-010-0000 16-11-101-010-0000 16-11-1101-010-0000 16-11-1101-010-0000 16-11-1101-010-0000 16-11-1101-0000 16-11-1101-0000 16-02-317-040-0000 16-09-302-014-0000 16-09-302-014-0000 16-09-304-008-0000 | 402 N SPRINGFIELD AVE 4124 W CHICAGO AVE 336 N HARDING AVE 370 N AVERS AVE 375 N AVERS AVE 375 N AVERS AVE 3935 W ERIE ST 3960 W ERIE ST 3960 W ERIE ST 401 N HARDING AVE 404 N SPRINGFIELD AVE 410 N SPRINGFIELD AVE 410 N SPRINGFIELD AVE 417 N HARDING AVE 436 N HAMLIN AVE 451 N AVERS AVE 458 N HAMLIN AVE 518 N AVERS AVE 3918 W HURON ST 3910 W HURON ST 3947 W ONTARIO ST 3947 W ONTARIO ST 3947 W ONTARIO ST 3955 W CHICAGO AVE 4946 W OHIO ST 344 N LOCKWOOD AVE | Owned by City | POS-2 RS-3 C3-1 PMD 9 RS-3 RS-3 RS-3 RS-3 RS-3 RS-3 RS-3 RS-3 | 37 AUSTIN 37 HUMBOLDT PARK 37 HUMBOLDT PARK 37 WEST GARFIELD PARK 38 WEST GARFIELD PARK 37 WEST GARFIELD PARK 37 HUMBOLDT PARK 37 AUSTIN 37 AUSTIN | Partially Verified Unverified Verified Verified Verified Unverified Verified Verified Verified | 12/1/1998 |
| 16-11-127-048-0000 16-03-429-031-0000 16-11-300-029-0000 16-11-303-006-0000 16-11-303-006-0000 16-11-303-006-0000 16-11-108-015-0000 16-11-108-015-0000 16-11-127-025-0000 16-11-127-047-0000 16-11-127-047-0000 16-11-127-019-0000 16-11-129-032-0000 16-11-129-032-0000 16-11-129-032-0000 16-11-129-032-0000 16-11-101-038-0000 16-11-101-038-0000 16-11-110-015-0000 16-11-110-015-0000 16-09-214-025-0000 16-09-214-025-0000 16-09-214-025-0000 16-09-2317-040-0000 16-09-2317-040-0000 16-09-2317-040-0000 16-09-2311-040-0000 16-09-2311-040-0000 16-09-2311-040-0000 16-09-2311-040-0000 16-09-2311-040-0000 16-09-2311-040-0000 16-09-2311-040-0000 | 402 N SPRINGFIELD AVE 4124 W CHICAGO AVE 336 N HARDING AVE 370 N AVERS AVE 375 N AVERS AVE 3935 W ERIE ST 3962 W ERIE ST 3966 W ERIE ST 401 N HARDING AVE 404 N SPRINGFIELD AVE 410 N SPRINGFIELD AVE 410 N SPRINGFIELD AVE 410 N SPRINGFIELD AVE 411 N HARDING AVE 436 N HAMLIN AVE 436 N HAMLIN AVE 431 N AVERS AVE 3918 W HURON ST 3944 W OHIO ST 3947 W ONTARIO ST 916 N HARDING AVE 4946 W OHIO ST 344 N LOCKWOOD AVE 4946 W OHIO ST 344 N LOCKWOOD AVE 1000 N AVERS AVE | Owned by City | POS-2 RS-3 C3-1 PMD 9 RS-3 RS-3 RS-3 RS-3 RS-3 RS-3 RS-3 RS-3 | 37 AUSTIN 37 HUMBOLDT PARK 37 HUMBOLDT PARK 37 WEST GARFIELD PARK 37 WEST GARFIELD PARK 37 WEST GARFIELD PARK 37 HUMBOLDT PARK 37 WEST GARFIELD PARK 37 WEST GARFIELD PARK | Partially Verified Unverified Verified Verified Verified Unverified Verified Verified Verified Verified Verified Verified Verified | 12/1/1998 |
| 16-11-127-048-0000 16-03-429-031-0000 16-11-300-029-0000 16-11-302-009-0000 16-11-303-006-0000 16-11-303-006-0000 16-11-108-015-0000 16-11-108-016-0000 16-11-127-047-0000 16-11-127-047-0000 16-11-127-044-0000 16-11-129-032-0000 16-11-129-032-0000 16-11-129-032-0000 16-11-120-032-0000 16-11-101-038-0000 16-11-101-038-0000 16-11-101-010-0000 16-11-1101-010-0000 16-11-1101-010-0000 16-11-1101-010-0000 16-11-1101-010-0000 16-02-317-040-0000 16-02-317-040-0000 16-02-311-040-0000 16-02-311-040-0000 16-03-314-040-0000 16-03-314-040-0000 16-03-314-040-0000 16-03-314-040-0000 16-03-314-040-0000 16-03-314-040-0000 16-03-314-040-0000 16-03-314-040-0000 16-03-314-040-0000 16-11-1101-03-0000 | 402 N SPRINGFIELD AVE 4124 W CHICAGO AVE 336 N HARDING AVE 370 N AVERS AVE 375 N AVERS AVE 375 N AVERS AVE 3935 W ERIE ST 3960 W ERIE ST 3960 W ERIE ST 401 N HARDING AVE 404 N SPRINGFIELD AVE 410 N SPRINGFIELD AVE 410 N SPRINGFIELD AVE 417 N HARDING AVE 436 N HAMLIN AVE 451 N AVERS AVE 3918 W HURON ST 3910 W HURON ST 3947 W ONTARIO ST 3937 W ONTARIO ST 3937 W ONTARIO ST 916 N HARDING AVE 5025 W CHICAGO AVE 4946 W OHIO ST 344 N LOCKWOOD AVE 1000 N AVERS AVE 514 N AVERS AVE 539 N PULASKI RD | Owned by City | POS-2 RS-3 C3-1 PMD 9 RS-3 RS-3 RS-3 RS-3 RS-3 RS-3 RS-3 RS-3 | 37 AUSTIN 37 HUMBOLDT PARK 37 HUMBOLDT PARK 37 WEST GARFIELD PARK 37 WEST GARFIELD PARK 37 WEST GARFIELD PARK 38 HUMBOLDT PARK 37 HUMBOLDT PARK | Partially Verified Unverified Verified Verified Verified Unverified Verified Verified Verified Verified Verified Verified Verified Verified | 12/1/1998 |
| 16-11-127-048-0000 16-03-429-031-0000 16-11-300-29-0000 16-11-302-009-0000 16-11-303-006-0000 16-11-303-006-0000 16-11-108-015-0000 16-11-108-016-0000 16-11-108-016-0000 16-11-127-047-0000 16-11-127-047-0000 16-11-127-044-0000 16-11-129-0010000 16-11-129-0010000 16-11-129-010000 16-11-108-018-0000 16-11-101-018-0000 16-11-101-018-0000 16-11-101-010-0000 16-11-101-010-0000 16-02-317-040-0000 16-09-210-210-0000 16-09-210-210-0000 16-09-210-310-0000 16-09-310-310-0000 16-11-1300-013-0000 16-11-1300-013-0000 16-11-1300-013-0000 16-11-1300-013-0000 16-11-1300-013-0000 16-11-1300-013-0000 16-11-1300-013-0000 16-11-1100-010-0000 16-11-1108-028-0000 16-11-1100-013-0000 16-11-1100-013-0000 16-11-1100-013-0000 16-11-1100-013-0000 16-11-1100-013-0000 16-11-1100-013-0000 | 402 N SPRINGFIELD AVE 4124 W CHICAGO AVE 336 N HARDING AVE 370 N AVERS AVE 375 N AVERS AVE 3935 W ERIE ST 3962 W ERIE ST 401 N HARDING AVE 404 N SPRINGFIELD AVE 410 N SPRINGFIELD AVE 411 N HARDING AVE 436 N HARDING AVE 436 N HARDING AVE 436 N HARDING AVE 436 N HARDING AVE 431 N AVERS AVE 518 N AVERS AVE 518 N AVERS AVE 51910 W HURON ST 3910 W HURON ST 3947 W ONTARIO ST 3937 W ONTARIO ST 3937 W ONTARIO ST 3948 W OHIO ST 344 N LOCKWOOD AVE 5000 N AVERS AVE 514 N AVERS AVE 514 N AVERS AVE 515 N AVERS AVE 515 N OHIO ST 347 N COCKWOOD AVE 5100 N AVERS AVE 514 N AVERS AVE 514 N AVERS AVE 515 N PULLASKI RD 337 N PULLASKI RD 337 N PULLASKI RD 3396 W ERIE ST 3950 W OHIO ST | Owned by City | POS-2 RS-3 C3-1 PMD 9 RS-3 RS-3 RS-3 RS-3 RS-3 RS-3 RS-3 RS-3 | 37 AUSTIN 37 HUMBOLDT PARK 37 HUMBOLDT PARK 37 WEST GARFIELD PARK 38 WEST GARFIELD PARK 37 WEST GARFIELD PARK 37 HUMBOLDT PARK | Partially Verified Unverified Unverified Verified Unverified Verified | 12/1/1998 |
| 16-11-127-048-0000 16-03-429-031-0000 16-11-302-009-0000 16-11-302-009-0000 16-11-302-009-0000 16-11-303-006-0000 16-11-108-015-0000 16-11-108-016-0000 16-11-127-025-0000 16-11-127-025-0000 16-11-127-025-0000 16-11-127-019-0000 16-11-129-032-0000 16-11-129-032-0000 16-11-129-032-0000 16-11-138-0000 16-11-108-018-0000 16-11-101-018-0000 16-11-101-019-0000 16-11-101-019-0000 16-11-101-019-0000 16-11-101-019-0000 16-02-311-040-0000 16-09-214-025-0000 16-09-311-040-0000 16-11-1100-01000 16-11-1100-010000 16-11-101-010000 16-09-311-040-0000 16-09-311-040-0000 16-09-311-040-0000 16-11-3100-012-0000 16-11-3100-012-0000 16-11-300-012-0000 16-11-300-012-0000 16-11-300-012-0000 16-11-300-012-0000 16-11-300-013-0000 16-11-300-013-0000 16-11-300-013-0000 16-11-300-013-0000 16-11-300-013-0000 | 402 N SPRINGFIELD AVE 4124 W CHICAGO AVE 336 N HARDING AVE 370 N AVERS AVE 375 N AVERS AVE 3935 W ERIE ST 3962 W ERIE ST 3960 W ERIE ST 401 N HARDING AVE 404 N SPRINGFIELD AVE 410 N SPRINGFIELD AVE 411 N HARDING AVE 436 N HAMLIN AVE 436 N HAMLIN AVE 436 N HAMLIN AVE 451 N AVERS AVE 458 N HAMLIN AVE 518 N AVERS AVE 319 W HURON ST 3910 W HURON ST 3917 W ONTARIO ST 3937 W ONTARIO ST 3937 W ONTARIO ST 3947 W ONTARIO ST 3950 W OHIO ST 344 N AVERS AVE 339 N PULASKI RD 337 N PULASKI RD 337 N PULASKI RD 337 N PULASKI RD 3395 W ERIE ST 3950 W OHIO ST | Owned by City | POS-2 RS-3 C3-1 PMD 9 RS-3 RS-3 RS-3 RS-3 RS-3 RS-3 RS-3 RS-3 | 37 AUSTIN 37 HUMBOLDT PARK 37 HUMBOLDT PARK 37 WEST GARFIELD PARK 37 WEST GARFIELD PARK 38 WEST GARFIELD PARK 39 HUMBOLDT PARK 37 WEST GARFIELD PARK 37 HUMBOLDT PARK | Partially Verified Unverified Verified Verified Verified Unverified Verified | 12/1/1998 |
| 16-11-127-048-0000 16-03-429-031-0000 16-11-300-029-0000 16-11-303-009-0000 16-11-303-006-0000 16-11-303-006-0000 16-11-108-015-0000 16-11-108-015-0000 16-11-108-016-0000 16-11-127-025-0000 16-11-127-047-0000 16-11-127-047-0000 16-11-127-019-0000 16-11-129-032-0000 16-11-129-032-0000 16-11-129-032-0000 16-11-129-032-0000 16-11-101-038-0000 16-11-101-038-0000 16-11-101-038-0000 16-11-101-038-0000 16-09-214-025-0000 16-09-214-025-0000 16-09-214-025-0000 16-09-211-040-0000 16-11-1300-013-0000 16-11-1300-013-0000 16-11-1300-013-0000 16-11-1300-013-0000 16-11-1300-013-0000 16-11-110-028-0000 16-11-110-028-0000 16-11-110-028-0000 16-11-110-038-0000 16-11-110-038-0000 16-11-110-038-0000 16-11-110-038-0000 16-11-110-038-0000 16-11-110-038-0000 16-11-1110-038-0000 | 402 N SPRINGFIELD AVE 4124 W CHICAGO AVE 336 N HARDING AVE 370 N AVERS AVE 375 N AVERS AVE 3935 W ERIE ST 3962 W ERIE ST 3960 W ERIE ST 401 N HARDING AVE 404 N SPRINGFIELD AVE 410 N SPRINGFIELD AVE 410 N SPRINGFIELD AVE 411 N HARDING AVE 436 N HAMLIN AVE 436 N HAMLIN AVE 4318 N AVERS AVE 3918 W HURON ST 3910 W HURON ST 3947 W ONTARIO ST 3947 W ONTARIO ST 916 N HARDING AVE 5025 W CHICAGO AVE 4946 W OHIO ST 344 N LOCKWOOD AVE 1000 N AVERS AVE 339 N PULASKI RD 337 N PULASKI RD | Owned by City | POS-2 RS-3 G3-1 PMD 9 RS-3 RS-3 RS-3 RS-3 RS-3 RS-3 RS-3 RS-3 | 37 AUSTIN 37 HUMBOLDT PARK 37 HUMBOLDT PARK 37 WEST GARFIELD PARK 37 WEST GARFIELD PARK 37 WEST GARFIELD PARK 37 HUMBOLDT PARK | Partially Verified Unverified Unverified Verified Unverified Verified Verified Verified Verified Verified Verified Verified Verified Verified Unverified | 12/1/1998 |
| 16-11-127-048-0000 16-03-429-031-0000 16-11-302-009-0000 16-11-302-009-0000 16-11-302-009-0000 16-11-303-006-0000 16-11-108-015-0000 16-11-108-016-0000 16-11-127-025-0000 16-11-127-025-0000 16-11-127-025-0000 16-11-127-019-0000 16-11-129-032-0000 16-11-129-032-0000 16-11-129-032-0000 16-11-138-0000 16-11-108-018-0000 16-11-101-018-0000 16-11-101-019-0000 16-11-101-019-0000 16-11-101-019-0000 16-11-101-019-0000 16-02-311-040-0000 16-09-214-025-0000 16-09-311-040-0000 16-11-1100-01000 16-11-1100-010000 16-11-101-010000 16-09-311-040-0000 16-09-311-040-0000 16-09-311-040-0000 16-11-3100-012-0000 16-11-3100-012-0000 16-11-300-012-0000 16-11-300-012-0000 16-11-300-012-0000 16-11-300-012-0000 16-11-300-013-0000 16-11-300-013-0000 16-11-300-013-0000 16-11-300-013-0000 16-11-300-013-0000 | 402 N SPRINGFIELD AVE 4124 W CHICAGO AVE 336 N HARDING AVE 370 N AVERS AVE 375 N AVERS AVE 3935 W ERIE ST 3962 W ERIE ST 3960 W ERIE ST 401 N HARDING AVE 404 N SPRINGFIELD AVE 410 N SPRINGFIELD AVE 411 N HARDING AVE 436 N HAMLIN AVE 436 N HAMLIN AVE 436 N HAMLIN AVE 451 N AVERS AVE 458 N HAMLIN AVE 518 N AVERS AVE 319 W HURON ST 3910 W HURON ST 3917 W ONTARIO ST 3937 W ONTARIO ST 3937 W ONTARIO ST 3947 W ONTARIO ST 3950 W OHIO ST 344 N AVERS AVE 339 N PULASKI RD 337 N PULASKI RD 337 N PULASKI RD 337 N PULASKI RD 3395 W ERIE ST 3950 W OHIO ST | Owned by City | POS-2 RS-3 C3-1 PMD 9 RS-3 RS-3 RS-3 RS-3 RS-3 RS-3 RS-3 RS-3 | 37 AUSTIN 37 HUMBOLDT PARK 37 HUMBOLDT PARK 37 WEST GARFIELD PARK 37 WEST GARFIELD PARK 38 WEST GARFIELD PARK 39 HUMBOLDT PARK 37 WEST GARFIELD PARK 37 HUMBOLDT PARK | Partially Verified Unverified Verified Verified Verified Unverified Verified | 12/1/1998 |
| 16-11-127-048-0000 16-03-429-031-0000 16-11-302-009-0000 16-11-302-009-0000 16-11-302-009-0000 16-11-108-015-0000 16-11-108-015-0000 16-11-108-015-0000 16-11-127-025-0000 16-11-127-025-0000 16-11-127-025-0000 16-11-127-019-0000 16-11-127-019-0000 16-11-129-032-0000 16-11-129-032-0000 16-11-129-024-0000 16-11-120-029-0000 16-11-101-038-0000 16-11-101-041-0000 16-11-110-010-0000 16-11-110-105-0000 16-09-301-0000 16-09-301-0000 16-09-301-0000 16-11-101-015-0000 16-09-301-0000 16-11-101-015-0000 16-09-301-0000 16-11-101-015-0000 16-09-301-0000 16-11-101-015-0000 16-11-101-015-0000 16-11-101-015-0000 16-11-101-015-0000 16-11-101-015-0000 16-11-101-015-0000 16-11-110-015-0000 16-11-110-015-0000 16-11-110-015-0000 16-11-110-013-0000 16-11-110-013-0000 16-11-110-013-0000 16-11-110-008-0000 16-11-110-008-0000 16-11-110-008-0000 | 402 N SPRINGFIELD AVE 4124 W CHICAGO AVE 336 N HARDING AVE 370 N AVERS AVE 375 N AVERS AVE 3935 W ERIE ST 3962 W ERIE ST 3960 W ERIE ST 401 N HARDING AVE 404 N SPRINGFIELD AVE 410 N SPRINGFIELD AVE 417 N HARDING AVE 436 N HARDING AVE 436 N HARDING AVE 436 N HARDING AVE 458 N HARDING AVE 458 N HARDING ST 3919 W HURON ST 3919 W HURON ST 3947 W ONTARIO ST 3937 W ONTARIO ST 3937 W ONTARIO ST 3948 W OHIO ST 344 N LOCKWOOD AVE 1000 N AVERS AVE 514 N AVERS AVE 514 N AVERS AVE 515 W CHICAGO AVE 4946 W OHIO ST 347 N PULASKI RD 337 N PULASKI RD 336 W ERIE ST 506 N SPRINGFIELD AVE 3951 W ONTARIO ST | Owned by City | POS-2 RS-3 C3-1 PMD 9 RS-3 RS-3 RS-3 RS-3 RS-3 RS-3 RS-3 RS-3 | 37 AUSTIN 37 HUMBOLDT PARK 37 HUMBOLDT PARK 37 HUMBOLDT PARK 37 WEST GARFIELD PARK 37 WEST GARFIELD PARK 37 HUMBOLDT PARK | Partially Verified Unverified Verified Verified Unverified | 12/1/1998 |
| 16-11-127-048-0000 16-03-429-031-0000 16-13-300-029-0000 16-11-302-009-0000 16-11-302-009-0000 16-11-302-009-0000 16-11-108-015-0000 16-11-108-016-0000 16-11-127-025-0000 16-11-127-025-0000 16-11-127-044-0000 16-11-127-019-0000 16-11-127-019-0000 16-11-129-032-0000 16-11-129-032-0000 16-11-129-024-0000 16-11-129-024-0000 16-11-101-038-0000 16-11-101-041-0000 16-11-110-1041-0000 16-11-110-1041-0000 16-11-110-1041-0000 16-11-110-105-0000 16-09-202-014-0000 16-09-202-014-0000 16-09-202-014-0000 16-09-202-014-0000 16-11-100-00000 16-11-100-0000000000 | 402 N SPRINGFIELD AVE 4124 W CHICAGO AVE 336 N HARDING AVE 370 N AVERS AVE 375 N AVERS AVE 3935 W ERIE ST 3962 W ERIE ST 3960 W ERIE ST 401 N HARDING AVE 404 N SPRINGFIELD AVE 410 N SPRINGFIELD AVE 417 N HARDING AVE 436 N HARLIN AVE 436 N HARLIN AVE 4518 N AVERS AVE 3918 W HURON ST 3919 W HURON ST 3919 W HURON ST 3937 W ONTARIO ST 3937 W ONTARIO ST 3937 W ONTARIO ST 3044 N LOCKWODD AVE 1000 N AVERS AVE 514 N AVERS AVE 515 N AVERS AVE 516 N HARDING AVE 5025 W CHICAGO AVE 4946 W OHIO ST 344 N LOCKWODD AVE 1000 N AVERS AVE 514 N AVERS AVE 514 N AVERS AVE 519 N OHIO ST 393 N PULASKI RD 393 N PULASKI RD 3936 W ERIE ST 5950 W OHIO ST 506 N SPRINGFIELD AVE 3951 W ONTARIO ST 507 N CENTRAL AVE 51524 W KINZIE ST 4856 W RACE AVE | Owned by City | POS-2 RS-3 C3-1 PMD 9 RS-3 RS-3 RS-3 RS-3 RS-3 RS-3 RS-3 RS-3 | 37 AUSTIN 37 HUMBOLDT PARK 37 HUMBOLDT PARK 37 WEST GARFIELD PARK 37 WEST GARFIELD PARK 37 WEST GARRIELD PARK 37 HUMBOLDT PARK 38 HUMBOLDT PARK 39 HUMBOLDT PARK 31 HUMBOLDT PAR | Partially Verified Unverified Unverified Verified Unverified | 12/1/1998 |
| 16-11-127-048-0000 16-03-429-031-0000 16-11-300-029-0000 16-11-302-009-0000 16-11-302-009-0000 16-11-302-009-0000 16-11-108-015-0000 16-11-108-015-0000 16-11-127-025-0000 16-11-127-025-0000 16-11-127-025-0000 16-11-127-039-0000 16-11-127-039-0000 16-11-129-032-0000 16-11-129-032-0000 16-11-129-032-0000 16-11-138-0000 16-11-103-0000 16-11-101-0000 16-11-101-0000 16-11-101-0000 16-11-101-0000 16-11-101-0000 16-11-101-0000 16-11-101-0000 16-11-101-0000 16-11-101-0000 16-11-101-0000 16-11-101-0000 16-11-101-0000 16-11-101-0000 16-11-101-0000 16-11-101-0000 16-11-101-0000 16-11-101-0000 16-11-101-0000 16-11-101-0000 16-11-101-0000 16-11-101-0000 16-11-101-0000 16-11-101-0000 16-11-101-0000 16-11-101-0000 16-11-101-0000 16-11-101-0000 16-11-101-0000 16-11-101-0000 16-11-101-0000 16-11-101-0000 16-11-101-0000 16-11-101-0000 16-11-101-0000 16-11-101-00000 16-11-101-001-0000 16-10-101-000000 16-10-101-00000 16-09-124-030-0000 16-09-22-031-0000 | 402 N SPRINGFIELD AVE 4124 W CHICAGO AVE 336 N HARDING AVE 370 N AVERS AVE 375 N AVERS AVE 3935 W ERIE ST 3962 W ERIE ST 3960 W ERIE ST 401 N HARDING AVE 404 N SPRINGFIELD AVE 410 N SPRINGFIELD AVE 410 N SPRINGFIELD AVE 411 N AVEN AVE 436 N HARDING AVE 436 N HARDING AVE 436 N HARDING AVE 431 N AVERS AVE 431 N AVERS AVE 431 N AVERS AVE 4310 W HURON ST 3844 W OHIO ST 3937 W ONTARIO ST 3937 W ONTARIO ST 3937 W ONTARIO ST 344 N LOCKWOOD AVE 4046 W OHIO ST 344 N LOCKWOOD AVE 514 N AVERS AVE 514 N AVERS AVE 539 N PULLASKI RD 337 N PULLASKI RD 337 N PULLASKI RD 3336 W ERIE ST 3950 W OHIO ST 606 N SPRINGFIELD AVE 3951 W ONTARIO ST 3951 W ONTARIO ST 3957 W ERIE ST 557 N CENTRAL AVE 5224 W KINZIE ST 4856 W RACE AVE 4814 W HUBBARD ST | Owned by City | POS-2 R5-3 C3-1 PMD 9 R5-3 R5-3 R5-3 R5-3 R5-3 R5-3 R5-3 R5-3 | 37 AUSTIN 37 HUMBOLDT PARK 37 HUMBOLDT PARK 37 WEST GARFIELD PARK 38 WEST GARFIELD PARK 38 WEST GARFIELD PARK 39 HUMBOLDT PARK 37 HUMBOLDT PARK 37 HUMBOLDT PARK 38 HUMBOLDT PARK 38 HUMBOLDT PARK 39 HUMBOLDT PARK 37 HUMBOLDT PARK 37 HUMBOLDT PARK 37 HUMBOLDT PARK 38 HUMBOLDT PARK 38 HUMBOLDT PARK 39 HUMBOLDT PARK 37 HUMBOLDT PARK 37 HUMBOLDT PARK 37 HUMBOLDT PARK 38 HUMBOLDT PARK 38 HUMBOLDT PARK 39 HUMBOLDT PARK 37 HUMBOLDT PARK 37 HUMBOLDT PARK 38 HUMBOLDT PARK 38 HUMBOLDT PARK 39 HUMBOLDT PARK 37 HUMBOLDT PARK 38 HUMBOLDT PARK 38 HUMBOLDT PARK 39 HUMBOLDT PARK 37 HUMBOLDT PARK 37 HUMBOLDT PARK 38 WEST GARFIELD PARK 39 WEST GARFIELD PARK 39 HUMBOLDT PARK 31 HU | Partially Verified Unverified Verified Verified Verified Unverified | 12/1/1998 |
| 16-11-127-048-0000 16-03-429-031-0000 16-11-300-029-0000 16-11-303-006-0000 16-11-303-006-0000 16-11-103-015-0000 16-11-108-015-0000 16-11-108-015-0000 16-11-1108-016-0000 16-11-127-025-0000 16-11-127-047-0000 16-11-127-047-0000 16-11-127-049-0000 16-11-129-032-0000 16-11-129-032-0000 16-11-129-032-0000 16-11-129-032-0000 16-11-101-038-0000 16-11-101-038-0000 16-11-101-038-0000 16-11-101-038-0000 16-03-137-040-0000 16-03-131-040-0000 16-03-131-040-0000 16-11-1300-013-0000 16-11-1300-013-0000 16-11-1300-013-0000 16-11-1300-013-0000 16-11-1300-013-0000 16-11-110-038-0000 16-11-110-038-0000 16-11-110-038-0000 16-11-110-038-0000 16-11-110-038-0000 16-11-110-038-0000 16-11-110-038-0000 16-11-110-038-0000 16-11-110-038-0000 16-11-110-038-0000 16-11-110-038-0000 16-11-110-038-0000 16-11-110-038-0000 16-11-110-038-0000 16-11-110-038-0000 16-11-110-038-0000 16-11-110-038-0000 16-11-110-038-0000 16-11-110-038-0000 16-11-110-038-0000 16-11-110-038-0000 16-03-128-033-0000 16-03-128-033-0000 16-03-128-033-0000 16-03-128-033-0000 | 402 N SPRINGFIELD AVE 4124 W CHICAGO AVE 336 N HARDING AVE 370 N AVERS AVE 375 N AVERS AVE 3935 W ERIE ST 3962 W ERIE ST 3960 W ERIE ST 401 N HARDING AVE 404 N SPRINGFIELD AVE 410 N SPRINGFIELD AVE 410 N SPRINGFIELD AVE 411 N HARDING AVE 436 N HAMLIN AVE 436 N HAMLIN AVE 4318 N AVERS AVE 3918 W HURON ST 3910 W HURON ST 3910 W HURON ST 3947 W ONTARIO ST 916 N HARDING AVE 5025 W CHICAGO AVE 4946 W OHIO ST 344 N LOCKWOOD AVE 1000 N AVERS AVE 339 N PULASKI RD 337 N PULASKI RD 337 N PULASKI RD 337 N PULASKI RD 3936 W ERIE ST 3950 W OHIO ST 606 N SPRINGFIELD AVE 3951 W ONTARIO ST 3957 W ERIE ST 3957 W CENTRAL IND 557 N CENTRAL IND 557 N CENTRAL IND 558 W RACE AVE 4816 W HUBBARD ST 3942 W CHICAGO AVE | Owned by City | POS-2 RS-3 C3-1 PMD 9 RS-3 RS-3 RS-3 RS-3 RS-3 RS-3 RS-3 RS-3 | 37 AUSTIN 37 HUMBOLDT PARK 37 HUMBOLDT PARK 37 WEST GARFIELD PARK 38 WEST GARFIELD PARK 37 WEST GARFIELD PARK 37 HUMBOLDT PARK 37 HUMBOLDT PARK 38 HUMBOLDT PARK 37 HUMBOLDT PARK 38 HUMBOLDT PARK 37 HUMBOLDT PARK 38 HUMBOLDT PARK 38 HUMBOLDT PARK 39 HUMBOLDT PARK 37 HUMBOLDT PARK 37 HUMBOLDT PARK 38 HUMBOLDT PARK 38 HUMBOLDT PARK 38 HUMBOLDT PARK 39 HUMBOLDT PARK 31 HUMBOLDT PARK 37 HUMBOLDT PARK 37 HUMBOLDT PARK 38 HUMBOLDT PARK 38 HUMBOLDT PARK 39 HUMBOLDT PARK 31 HUMBOLDT PARK 37 HUMBOLDT PARK 38 HUMBOLDT PARK 38 HUMBOLDT PARK 39 HUMBOLDT PARK 30 HUMBOLDT PARK 31 HUMBOLDT PARK | Partially Verified Unverified Unverified Verified Unverified | 12/1/1998 |
| 16-11-127-048-0000 16-03-429-031-0000 16-11-302-009-0000 16-11-302-009-0000 16-11-302-009-0000 16-11-302-009-0000 16-11-108-015-0000 16-11-108-016-0000 16-11-127-025-0000 16-11-127-025-0000 16-11-127-025-0000 16-11-127-044-0000 16-11-127-019-0000 16-11-129-032-0000 16-11-129-032-0000 16-11-129-032-0000 16-11-139-032-0000 16-11-101-041-0000 16-11-101-041-0000 16-11-101-041-0000 16-11-101-041-0000 16-11-101-041-0000 16-11-101-041-0000 16-11-101-041-0000 16-11-101-041-0000 16-11-101-041-0000 16-11-101-041-0000 16-11-101-041-0000 16-11-101-041-0000 16-11-101-041-0000 16-11-101-041-0000 16-11-101-041-0000 16-11-101-041-0000 16-11-101-041-0000 16-11-101-041-0000 16-11-101-041-0000 16-11-101-041-0000 16-11-101-041-0000 16-11-101-041-0000 16-11-101-041-0000 16-11-101-041-0000 16-11-110-041-0000 16-11-110-041-0000 16-11-110-041-0000 16-11-110-041-0000 16-11-110-041-0000 16-11-110-041-0000 16-11-110-041-0000 16-11-110-041-0000 16-11-110-041-0000 16-11-110-041-0000 16-11-110-041-0000 16-11-110-041-0000 16-11-110-041-0000 16-11-110-041-0000 16-11-110-041-0000 16-11-110-041-0000 16-11-110-041-0000 16-11-110-041-0000 16-11-110-041-0000 16-11-110-041-0000 16-11-110-041-0000 | 402 N SPRINGFIELD AVE 4124 W CHICAGO AVE 336 N HARDING AVE 375 N AVERS AVE 375 N AVERS AVE 3935 W ERIE ST 3962 W ERIE ST 3960 W ERIE ST 401 N HARDING AVE 404 N SPRINGFIELD AVE 410 N SPRINGFIELD AVE 417 N HARDING AVE 436 N HAMLIN AVE 458 N HAMLIN AVE 451 N AVERS AVE 458 N HAMLIN AVE 518 N AVERS AVE 3918 W HURON ST 3910 W HURON ST 3910 W HURON ST 3917 W ONTARIO ST 3937 W ONTARIO ST 3937 W ONTARIO ST 3947 W ONTARIO ST 3948 W OHIO ST 344 N LOCKWOOD AVE 514 N AVERS AVE 515 N AVERS AVE 514 N AVERS AVE 514 N AVERS AVE 515 N OHIO ST 516 OHIO ST 517 OHIO ST 518 OHIO ST 519 | Owned by City | POS-2 RS-3 CS-1 PMD 9 RS-3 RS-3 RS-3 RS-3 RS-3 RS-3 RS-3 RS-3 | 37 AUSTIN 37 HUMBOLDT PARK 37 HUMBOLDT PARK 37 WEST GARFIELD PARK 38 WEST GARFIELD PARK 37 WEST GARRIELD PARK 38 HUMBOLDT PARK 38 HUMBOLDT PARK 38 HUMBOLDT PARK 39 HUMBOLDT PARK 37 HUMBOLDT PARK 37 HUMBOLDT PARK 37 HUMBOLDT PARK 38 HUMBOLDT PARK 38 HUMBOLDT PARK 39 HUMBOLDT PARK 37 HUMBOLDT PARK 37 HUMBOLDT PARK 38 HUMBOLDT PARK 38 HUMBOLDT PARK 39 HUMBOLDT PARK 37 HUMBOLDT PARK 37 HUMBOLDT PARK 38 HUMBOLDT PARK 38 HUMBOLDT PARK 39 HUMBOLDT PARK 30 HUMBOLDT PARK 31 HUMBOLDT PARK 37 HUMBOLDT PARK 38 HUMBOLDT PARK 38 HUMBOLDT PARK 39 HUMBOLDT PARK 31 HUMBOLDT PARK 31 HUMBOLDT PARK 37 HUMBOLDT PARK 38 HUMBOLDT PARK 39 HUMBOLDT PARK 31 HUMBOLDT PARK | Partially Verified Unverified Unverified Verified Unverified | 12/1/1998 |
| 16-11-127-048-0000 16-03-429-031-0000 16-11-300-029-0000 16-11-303-006-0000 16-11-303-006-0000 16-11-103-015-0000 16-11-108-015-0000 16-11-108-015-0000 16-11-1108-016-0000 16-11-127-025-0000 16-11-127-047-0000 16-11-127-047-0000 16-11-127-049-0000 16-11-129-032-0000 16-11-129-032-0000 16-11-129-032-0000 16-11-129-032-0000 16-11-101-038-0000 16-11-101-038-0000 16-11-101-038-0000 16-11-101-038-0000 16-03-137-040-0000 16-03-131-040-0000 16-03-131-040-0000 16-11-1300-013-0000 16-11-1300-013-0000 16-11-1300-013-0000 16-11-1300-013-0000 16-11-1300-013-0000 16-11-110-038-0000 16-11-110-038-0000 16-11-110-038-0000 16-11-110-038-0000 16-11-110-038-0000 16-11-110-038-0000 16-11-110-038-0000 16-11-110-038-0000 16-11-110-038-0000 16-11-110-038-0000 16-11-110-038-0000 16-11-110-038-0000 16-11-110-038-0000 16-11-110-038-0000 16-11-110-038-0000 16-11-110-038-0000 16-11-110-038-0000 16-11-110-038-0000 16-11-110-038-0000 16-11-110-038-0000 16-11-110-038-0000 16-03-128-033-0000 16-03-128-033-0000 16-03-128-033-0000 16-03-128-033-0000 | 402 N SPRINGFIELD AVE 4124 W CHICAGO AVE 336 N HARDING AVE 370 N AVERS AVE 375 N AVERS AVE 3935 W ERIE ST 3962 W ERIE ST 3960 W ERIE ST 401 N HARDING AVE 404 N SPRINGFIELD AVE 410 N SPRINGFIELD AVE 410 N SPRINGFIELD AVE 411 N HARDING AVE 436 N HAMLIN AVE 436 N HAMLIN AVE 4318 N AVERS AVE 3918 W HURON ST 3910 W HURON ST 3910 W HURON ST 3947 W ONTARIO ST 916 N HARDING AVE 5025 W CHICAGO AVE 4946 W OHIO ST 344 N LOCKWOOD AVE 1000 N AVERS AVE 339 N PULASKI RD 337 N PULASKI RD 337 N PULASKI RD 337 N PULASKI RD 3936 W ERIE ST 3950 W OHIO ST 606 N SPRINGFIELD AVE 3951 W ONTARIO ST 3957 W ERIE ST 3957 W CENTRAL IND 557 N CENTRAL IND 557 N CENTRAL IND 558 W RACE AVE 4816 W HUBBARD ST 3942 W CHICAGO AVE | Owned by City | POS-2 RS-3 C3-1 PMD 9 RS-3 RS-3 RS-3 RS-3 RS-3 RS-3 RS-3 RS-3 | 37 AUSTIN 37 HUMBOLDT PARK 37 HUMBOLDT PARK 37 WEST GARFIELD PARK 38 WEST GARFIELD PARK 37 WEST GARFIELD PARK 37 HUMBOLDT PARK 37 HUMBOLDT PARK 38 HUMBOLDT PARK 37 HUMBOLDT PARK 38 HUMBOLDT PARK 37 HUMBOLDT PARK 38 HUMBOLDT PARK 38 HUMBOLDT PARK 39 HUMBOLDT PARK 37 HUMBOLDT PARK 37 HUMBOLDT PARK 38 HUMBOLDT PARK 38 HUMBOLDT PARK 38 HUMBOLDT PARK 39 HUMBOLDT PARK 31 HUMBOLDT PARK 37 HUMBOLDT PARK 37 HUMBOLDT PARK 38 HUMBOLDT PARK 38 HUMBOLDT PARK 39 HUMBOLDT PARK 31 HUMBOLDT PARK 37 HUMBOLDT PARK 38 HUMBOLDT PARK 38 HUMBOLDT PARK 39 HUMBOLDT PARK 30 HUMBOLDT PARK 31 HUMBOLDT PARK | Partially Verified Unverified Unverified Verified Unverified | 12/1/1998 |
| 16-11-127-048-0000 16-03-429-031-0000 16-11-300-029-0000 16-11-302-009-0000 16-11-302-009-0000 16-11-108-015-0000 16-11-108-015-0000 16-11-108-016-0000 16-11-127-025-0000 16-11-127-025-0000 16-11-127-039-0000 16-11-127-039-0000 16-11-129-032-0000 16-11-129-032-0000 16-11-129-032-0000 16-11-129-032-0000 16-11-139-032-0000 16-11-101-038-0000 16-11-101-038-0000 16-11-101-038-0000 16-11-101-038-0000 16-11-108-018-018-018-018-018-018-018-018- | 402 N SPRINGFIELD AVE 4124 W CHICAGO AVE 336 N HARDING AVE 375 N AVERS AVE 375 N AVERS AVE 375 N AVERS AVE 3935 W ERIE ST 3962 W ERIE ST 3960 W ERIE ST 401 N HARDING AVE 404 N SPRINGFIELD AVE 410 N SPRINGFIELD AVE 410 N SPRINGFIELD AVE 410 N SPRINGFIELD AVE 417 N HARDING AVE 436 N HAMLIN AVE 436 N HAMLIN AVE 4318 N AVERS AVE 3918 W HURON ST 3919 W HURON ST 3910 W HURON ST 3910 W HURON ST 3937 W ONTARIO ST 916 N HARDING AVE 404 N OHIO ST 3937 W ONTARIO ST 916 N HARDING AVE 5025 W CHICAGO AVE 4946 W OHIO ST 344 N LOCKWOOD AVE 1000 N AVERS AVE 514 N AVERS AVE 339 N PULASKI RD 337 N PULASKI RD 337 N PULASKI RD 338 W ERIE ST 3950 W OHIO ST 606 N SPRINGFIELD AVE 3951 W ONTARIO ST 3957 W ERIE ST 557 N CENTRAL AVE 5224 W KINZIE ST 4856 W RACE AVE 4814 W HUBBARD ST 3942 W CHICAGO AVE | Owned by City | POS-2 RS-3 C3-1 PMD 9 RS-3 RS-3 RS-3 RS-3 RS-3 RS-3 RS-3 RS-3 | 37 AUSTIN 37 HUMBOLDT PARK 37 WEST GARFIELD PARK 37 WEST GARFIELD PARK 37 WEST GARFIELD PARK 37 WEST GARFIELD PARK 37 HUMBOLDT PARK 37 AUSTIN 37 AUSTIN 37 AUSTIN 37 HUMBOLDT PARK 37 HUMBOLDT PARK 37 AUSTIN 37 HUMBOLDT PARK 37 HU | Partially Verified Unverified Verified Verified Verified Unverified Verified Verified | 12/1/1998 |
| 16-11-127-048-0000 16-03-429-031-0000 16-11-300-029-0000 16-11-302-009-0000 16-11-302-009-0000 16-11-108-015-0000 16-11-108-015-0000 16-11-108-016-0000 16-11-127-025-0000 16-11-127-025-0000 16-11-127-035-0000 16-11-127-035-0000 16-11-129-032-0000 16-11-129-032-0000 16-11-129-032-0000 16-11-129-032-0000 16-11-139-032-0000 16-11-101-038-0000 16-11-101-038-0000 16-11-101-038-0000 16-11-101-038-0000 16-11-101-038-0000 16-11-101-038-0000 16-11-101-038-0000 16-11-101-038-0000 16-11-108-038-0000 16-11-110-038-0000 16-11-1108-038-0000 16-11-1108-038-0000 16-11-1108-038-0000 16-11-1108-038-0000 16-11-1108-038-0000 16-11-1108-038-0000 16-11-1108-038-0000 16-11-1108-038-0000 16-11-1108-038-0000 16-11-1108-038-0000 16-11-1108-038-0000 16-11-1108-038-0000 16-11-1108-038-0000 16-11-1108-038-0000 16-11-1108-038-0000 16-11-1108-038-0000 16-11-1108-038-0000 16-11-1108-038-0000 16-11-1108-038-0000 16-11-1108-038-0000 16-03-235-038-0000 16-03-235-038-0000 16-03-235-038-0000 16-03-235-038-0000 16-03-235-038-0000 16-03-235-038-0000 16-03-235-038-0000 16-03-235-038-0000 16-03-235-038-0000 16-03-235-038-0000 16-03-235-038-0000 16-03-235-038-0000 16-03-235-038-0000 16-03-205-0000 16-03-205-0000 16-03-205-0000 16-03-205-0000 16-03-205-0000 16-03-205-0000 16-03-205-0000 16-03-205-0000 | 402 N SPRINGFIELD AVE 4124 W CHICAGO AVE 336 N HARDING AVE 370 N AVERS AVE 375 N AVERS AVE 3935 W ERIE ST 3962 W ERIE ST 3960 W ERIE ST 401 N HARDING AVE 404 N SPRINGFIELD AVE 410 N SPRINGFIELD AVE 410 N SPRINGFIELD AVE 411 N HARDING AVE 436 N HAMLIN AVE 436 N HAMLIN AVE 431 N AVERS AVE 431 N AVERS AVE 431 N AVERS AVE 431 N AVERS AVE 431 N HARDING ST 3912 W HURON ST 3844 W OHIO ST 3937 W ONTARIO ST 916 N HARDING AVE 404 W OHIO ST 344 N LOCKWOOD AVE 4046 W OHIO ST 344 N LOCKWOOD AVE 4046 W OHIO ST 344 N LOCKWOOD AVE 514 N AVERS AVE 339 N PULASKI RD 337 N PULASKI RD 337 N PULASKI RD 337 N PULASKI RD 337 W ORTARIO ST 3957 W ERIE ST 3950 W OHIO ST 560 N SPRINGFIELD AVE 3951 W ONTARIO ST 3957 W ERIE ST 575 N CENTRAL AVE 5224 W KINZIE ST 4856 W RACE AVE 4814 W HUBBARD ST 3942 W CHICAGO AVE 4815 N LARAMIE AVE 3944 W CHICAGO AVE 4816 W CHICAGO AVE 4816 W CHICAGO AVE 4816 W CHICAGO AVE 4816 W CHICAGO AVE | Owned by City | POS-2 R5-3 C3-1 PMD 9 R5-3 R5-3 R5-3 R5-3 R5-3 R5-3 R5-3 R5-3 | 37 AUSTIN 37 HUMBOLDT PARK 37 WEST GARFIELD PARK 37 WEST GARFIELD PARK 37 WEST GARFIELD PARK 37 WEST GARFIELD PARK 37 HUMBOLDT PARK 38 HUMBOLDT PARK 39 HUMBOLDT PARK 31 HUMBOLDT PARK | Partially Verified Unverified Unverified Verified Unverified Verified | 12/1/1998 - 12/1/1998 - 12/1/1998 - 12/1/1998 - 12/1/1998 - 12/1/1998 - 7/17/1998 - 4/3/1998 - 5/28/2003 - 5/28/2003 - 11/14/2005 - 8/25/2014 - |
| 16-11-127-048-0000 16-03-429-031-0000 16-11-302-009-0000 16-11-302-009-0000 16-11-303-006-0000 16-11-108-015-0000 16-11-108-015-0000 16-11-127-025-0000 16-11-127-025-0000 16-11-127-025-0000 16-11-127-025-0000 16-11-127-032-0000 16-11-127-032-0000 16-11-129-032-0000 16-11-129-032-0000 16-11-129-032-0000 16-11-129-032-0000 16-11-129-032-0000 16-11-101-038-0000 16-11-101-038-0000 16-11-101-041-0000 16-11-110-105-0000 16-11-110-105-0000 16-09-202-014-0000 16-09-202-014-0000 16-09-202-014-0000 16-11-108-028-0000 16-11-108-028-0000 16-11-108-028-0000 16-11-108-038-0000 16-11-108-038-0000 16-11-108-038-0000 16-11-108-038-0000 16-11-108-038-0000 16-11-108-038-0000 16-11-108-038-0000 16-11-108-038-0000 16-11-108-038-0000 16-11-108-038-0000 16-11-108-038-0000 16-11-108-038-0000 16-11-108-038-0000 16-11-108-038-0000 16-11-108-038-0000 16-03-235-038-0000 16-03-235-038-0000 16-03-235-038-0000 16-03-235-038-0000 16-03-235-038-0000 16-03-238-038-0000 16-03-238-038-0000 16-03-238-038-0000 16-03-238-038-0000 16-03-238-038-0000 16-03-238-038-0000 16-03-238-038-0000 16-03-238-038-0000 16-03-238-038-0000 16-03-238-038-0000 16-03-238-038-0000 16-03-238-038-0000 16-03-238-038-0000 16-03-238-038-0000 16-03-238-038-0000 | 402 N SPRINGFIELD AVE 4124 W CHICAGO AVE 336 N HARDING AVE 370 N AVERS AVE 375 N AVERS AVE 375 N AVERS AVE 3935 W ERIE ST 3962 W ERIE ST 3960 W ERIE ST 401 N HARDING AVE 404 N SPRINGFIELD AVE 410 N SPRINGFIELD AVE 417 N HARDING AVE 436 N HARDING AVE 436 N HARDING AVE 436 N HARDING AVE 436 N HARDING AVE 4318 N AVERS AVE 518 N AVERS AVE 518 N AVERS AVE 518 N AVERS AVE 51910 W HURON ST 3910 W HURON ST 3917 W ONTARIO ST 3937 W ONTARIO ST 3937 W ONTARIO ST 3937 W ONTARIO ST 3937 W ONTARIO ST 344 N LOCKWOOD AVE 5025 W CHICAGO AVE 4946 W OHIO ST 344 N LOCKWOOD AVE 500 N AVERS AVE 514 N AVERS AVE 514 N AVERS AVE 539 N PULLASKI RD 337 N PULLASKI RD 336 W ERIE ST 557 N CENTRAL AVE 5224 W K HIZIE ST 4856 W RACE AVE 4814 W HUBBARD ST 3942 W CHICAGO AVE 815 N LARAMIE AVE 4314 W LARAMIE AVE 4314 N LARAMIE AVE | Owned by City | POS-2 RS-3 RS-3 RS-3 RS-3 RS-3 RS-3 RS-3 RS-3 | 37 AUSTIN 37 HUMBOLDT PARK 37 HUMBOLDT PARK 37 HUMBOLDT PARK 38 WEST GARFIELD PARK 38 WEST GARFIELD PARK 37 HUMBOLDT PARK 38 HUMBOLDT PARK 38 HUMBOLDT PARK 39 HUMBOLDT PARK 37 HUMBOLDT PARK 37 HUMBOLDT PARK 38 HUMBOLDT PARK 38 HUMBOLDT PARK 39 HUMBOLDT PARK 30 HUMBOLDT PARK 31 HUMBOLDT PARK 37 HUMBOLDT PARK 38 HUMBOLDT PARK 38 HUMBOLDT PARK 39 HUMBOLDT PARK 30 HUMBOLDT PARK 31 HUMBOLDT PARK 31 HUMBOLDT PARK 32 HUMBOLDT PARK 33 HUMBOLDT PARK 36 HUMBOLDT PARK 37 HUMBOLDT PARK 38 HUMBOLDT PARK 38 HUMBOLDT PARK 39 HUMBOLDT PARK 31 HUMBOLDT PARK 32 HUMBOLDT PARK 33 HUMBOLDT PARK 34 HUMBOLDT PARK 36 HUMBOLDT PARK 37 HUMBOLDT PARK 38 HUMBOLDT PARK 39 HUMBOLDT PARK 31 HUMBOLDT PARK 31 HUMBOLDT PARK 31 HUMBOLDT PARK 32 HUMBOLDT PARK 33 HUMBOLDT PARK 34 HUMBOLDT PARK 36 HUMBOLDT PARK 37 HUMBOLDT PARK 37 HUMBOLDT PARK 38 HUMBOLDT PARK 39 HUMBOLDT PARK 31 HUMBOLDT PARK 32 HUMBOLDT PARK 33 HUMBOLDT PARK 34 HUMBOLDT PARK 36 HUMBOLDT PARK 37 HUMBOLDT PARK 38 HUMBOLDT PARK 39 HUMBOLDT PARK 31 HUMBOLDT PARK | Partially Verified Unverified Verified Verified Verified Unverified | 12/1/1998 - 12/1/1998 - 12/1/1998 - 12/1/1998 - 12/5/2003 - 12/5/2003 - 7/17/1998 - 4/3/1998 - 4/3/1998 - 3/1/1978 - 3/1/1978 - 3/1/1978 - 11/14/2005 - 8/29/2014 - 10/9/1998 - |
| 16-11-127-048-0000 16-03-429-031-0000 16-11-302-009-0000 16-11-302-009-0000 16-11-302-009-0000 16-11-302-009-0000 16-11-108-015-0000 16-11-108-015-0000 16-11-108-016-0000 16-11-127-025-0000 16-11-127-025-0000 16-11-127-038-0000 16-11-129-032-0000 16-11-129-032-0000 16-11-129-032-0000 16-11-139-032-0000 16-11-139-032-0000 16-11-108-0000 16-11-108-0000 16-11-109-0000 16-11-109-0000 16-11-109-0000 16-11-109-0000 16-11-109-0000 16-11-109-0000 16-11-109-0000 16-11-109-0000 16-11-109-0000 16-11-109-0000 16-11-109-0000 16-11-109-0000 16-11-109-0000 16-11-109-0000 16-11-109-0000 16-11-109-0000 16-11-109-0000 16-11-109-0000 16-11-109-00000 16-11-109-00000 16-11-109-00000 16-11-109-00000 16-11-109-000000 16-11-109-000000 16-11-109-000000 16-11-109-0000000 16-11-109-0000000 16-11-109-000000000000000000000000000000 | 402 N SPRINGFIELD AVE 4124 W CHICAGO AVE 336 N HARDING AVE 370 N AVERS AVE 375 N AVERS AVE 3935 W ERIE ST 3962 W ERIE ST 3960 W ERIE ST 401 N HARDING AVE 404 N SPRINGFIELD AVE 410 N SPRINGFIELD AVE 411 N HARDING AVE 436 N HAMLIN AVE 436 N HAMLIN AVE 436 N HAMLIN AVE 451 N AVERS AVE 458 N HAMLIN AVE 518 N AVERS AVE 3918 W HURON ST 3910 W HURON ST 3910 W HURON ST 3937 W ONTARIO ST 916 N HARDING AVE 4944 W OHIO ST 344 N LOCKWOOD AVE 1000 N AVERS AVE 514 N AVERS AVE 514 N AVERS AVE 515 N OHIO ST 360 N SPRINGFIELD AVE 371 N PULASKI RD 371 N PULASKI RD 372 W OHIO ST 573 W ONTARIO ST 574 N OHIO ST 575 N CENTRAL AVE 575 N CE | Owned by City | POS-2 RS-3 CS-1 PMD 9 RS-3 RS-3 RS-3 RS-3 RS-3 RS-3 RS-3 RS-3 | 37 AUSTIN 37 HUMBOLDT PARK 37 WEST GARFIELD PARK 37 WEST GARFIELD PARK 38 WEST GARRIELD PARK 37 HUMBOLDT PARK 37 HUMBOLDT PARK 38 HUMBOLDT PARK 38 HUMBOLDT PARK 37 HUMBOLDT PARK 38 HUMBOLDT PARK 37 HUMBOLDT PARK 38 HUMBOLDT PARK 38 HUMBOLDT PARK 37 HUMBOLDT PARK 38 HUMBOLDT PARK 37 HUMBOLDT PARK 38 HUMBOLDT PARK 37 HUMBOLDT PARK 38 HUMBOLDT PARK 39 HUMBOLDT PARK 37 HUMBOLDT PARK 37 HUMBOLDT PARK 38 HUMBOLDT PARK 39 HUMBOLDT PARK 37 HUMBOLDT PARK 37 HUMBOLDT PARK 38 HUMBOLDT PARK 39 WEST GARFIELD PARK 37 HUMBOLDT PARK 38 HUMBOLDT PARK 39 HUMBOLDT PARK 30 WEST GARFIELD PARK 31 HUMBOLDT PARK 32 HUMBOLDT PARK 33 HUMBOLDT PARK 34 HUMBOLDT PARK 36 HUMBOLDT PARK 37 HUMBOLDT PARK 37 HUMBOLDT PARK 38 HUMBOLDT PARK 39 HUMBOLDT PARK 31 HUMBOLDT PARK 31 HUMBOLDT PARK 31 HUMBOLDT PARK 32 HUMBOLDT PARK 33 HUMBOLDT PARK 34 HUMBOLDT PARK 36 HUMBOLDT PARK 37 HUMBOLDT PARK 38 HUMBOLDT PARK 39 HUMBOLDT PARK 30 HUMBOLDT PARK 31 HUMBOLDT PARK 32 HUMBOLDT PARK 33 HUMBOLDT PARK 34 HUMBOLDT PARK 36 HUMBOLDT PARK 37 HUMBOLDT PARK 38 HUMBOLDT PARK 39 HUMBOLDT PARK 30 HUMBOLDT PARK 31 HU | Partially Verified Unverified Verified Verified Unverified Verified Verified Verified Verified Verified Verified Verified | 12/1/1998 - 12/1/1998 - 12/1/1998 - 12/1/1998 - 12/1/1998 - 12/1/1998 - 7/17/1998 - 4/3/1998 - 5/28/2003 - 5/28/2003 - 11/14/2005 - 8/25/2014 - |
| 16-11-127-048-0000 16-03-429-031-0000 16-11-300-029-0000 16-11-302-009-0000 16-11-302-009-0000 16-11-108-015-0000 16-11-108-015-0000 16-11-108-015-0000 16-11-128-015-0000 16-11-127-025-0000 16-11-127-047-0000 16-11-127-047-0000 16-11-127-049-0000 16-11-129-032-0000 16-11-129-021-0000 16-11-129-021-0000 16-11-129-021-0000 16-11-101-038-0000 16-11-101-038-0000 16-11-101-038-0000 16-11-101-038-0000 16-11-108-018-018-018-018-018-018-018-018- | 402 N SPRINGFIELD AVE 4124 W CHICAGO AVE 336 N HARDING AVE 375 N AVERS AVE 375 N AVERS AVE 375 N AVERS AVE 3935 W ERIE ST 3962 W ERIE ST 3960 W ERIE ST 401 N HARDING AVE 404 N SPRINGFIELD AVE 410 N SPRINGFIELD AVE 410 N SPRINGFIELD AVE 411 N HARDING AVE 436 N HAMLIN AVE 436 N HAMLIN AVE 431 N AVERS AVE 438 N HAMLIN AVE 518 N AVERS AVE 3918 W HURON ST 3918 W HURON ST 3947 W ONTARIO ST 3937 W ONTARIO ST 916 N HARDING AVE 5025 W CHICAGO AVE 4946 W OHIO ST 344 N LOCKWOODD AVE 1000 N AVERS AVE 514 N AVERS AVE 339 N PULLASKI RD 337 W ONTARIO ST 3957 W ERIE ST 3950 W OHIO ST 560 N SPRINGFIELD AVE 3951 W ONTARIO ST 3957 W ERIE ST 3950 W OHIO ST 4856 W RACE AVE 4816 W HUBBARD ST 3942 W CHICAGO AVE 4816 N HARDING ST 3942 W CHICAGO AVE 4816 N HARDING ST 3947 W ERIE ST 4856 W RACE AVE 4816 W HUBBARD ST 3942 W CHICAGO AVE 4816 N LARAMIE AVE 4816 W CORTEZ ST 1249 N LAVERGINE AVE 4818 W CHICAGO AVE 4818 N LARAMIE AVE 4818 W CHICAGO AVE 4818 N LARAMIE AVE 4818 W FERDINAND ST 3848 W LAKE ST | Owned by City | POS-2 RS-3 C3-1 PMD 9 RS-3 RS-3 RS-3 RS-3 RS-3 RS-3 RS-3 RS-3 | 37 AUSTIN 37 HUMBOLDT PARK 37 HUMBOLDT PARK 37 WEST GARFIELD PARK 38 WEST GARFIELD PARK 37 WEST GARFIELD PARK 38 HUMBOLDT PARK 38 HUMBOLDT PARK 38 HUMBOLDT PARK 39 HUMBOLDT PARK 37 HUMBOLDT PARK 37 HUMBOLDT PARK 37 HUMBOLDT PARK 38 HUMBOLDT PARK 38 HUMBOLDT PARK 39 HUMBOLDT PARK 37 HUMBOLDT PARK 37 HUMBOLDT PARK 37 HUMBOLDT PARK 38 HUMBOLDT PARK 38 HUMBOLDT PARK 39 HUMBOLDT PARK 37 HUMBOLDT PARK 37 HUMBOLDT PARK 38 HUMBOLDT PARK 39 HUMBOLDT PARK 30 HUMBOLDT PARK 31 HUMBOLDT PARK 37 HUMBOLDT PARK 38 HUMBOLDT PARK 39 HUMBOLDT PARK 37 HUMBOLDT PARK 38 HUMBOLDT PARK 39 HUMBOLDT PARK 37 HUMBOLDT PARK 38 HUMBOLDT PARK 39 HUMBOLDT PARK 31 HUMBOLDT PARK 32 HUMBOLDT PARK 33 HUMBOLDT PARK 34 HUMBOLDT PARK 35 HUMBOLDT PARK 36 HUMBOLDT PARK 37 HUMBOLDT PARK 37 HUMBOLDT PARK 38 HUMBOLDT PARK 39 HUMBOLDT PARK 30 HUMBOLDT PARK 31 HUMBOLDT PARK 31 HUMBOLDT PARK 32 HUMBOLDT PARK 33 HUMBOLDT PARK 34 HUMBOLDT PARK 35 HUMBOLDT PARK 36 HUMBOLDT PARK 37 HUMBOLDT PARK 38 HUMBOLDT PARK 39 HUMBOLDT PARK 30 HUMBOLDT PARK 31 HUMBOLDT PARK 31 HUMBOLDT PARK 32 HUMBOLDT PARK 33 HUMBOLDT PARK 34 HUMBOLDT PARK 35 HUMBOLDT PARK 36 HUMBOLDT PARK 37 HUMBOLDT PARK 38 HUMBOLDT PARK 38 HUMBOLDT PARK 39 HUMBOLDT PARK 30 HUMBOLDT PARK 31 HUMBOLDT PAR | Partially Verified Unverified Unverified Verified Unverified Verified | 12/1/1998 - 12/1/1998 - 12/1/1998 - 12/1/1998 - 12/5/2003 - 12/5/2003 - 7/17/1998 - 4/3/1998 - 4/3/1998 - 3/1/1978 - 3/1/1978 - 3/1/1978 - 11/14/2005 - 8/29/2014 - 10/9/1998 - |
| 16-11-127-048-0000 16-03-429-031-0000 16-13-30-0029-0000 16-11-302-009-0000 16-11-302-009-0000 16-11-303-006-0000 16-11-108-015-0000 16-11-108-016-0000 16-11-127-025-0000 16-11-127-025-0000 16-11-127-025-0000 16-11-127-019-0000 16-11-129-010-0000 16-11-129-010-0000 16-11-129-010-0000 16-11-129-010-0000 16-11-101-010-0000 16-11-101-010-0000 16-11-110-010-0000 16-11-110-010-0000 16-11-110-010-0000 16-11-110-010-0000 16-11-110-010-0000 16-11-110-010-0000 16-11-110-010-0000 16-11-110-010-0000 16-09-210-010-0000 16-09-210-010-0000 16-09-210-010-0000 16-11-100-010-0000 16-11-100-010-0000 16-11-110-010-0000 16-11-110-010-0000 16-11-110-010-0000 16-11-110-010-0000 16-11-110-010-0000 16-11-110-010-0000 16-11-110-010-0000 16-11-110-010-0000 16-11-110-010-0000 16-11-110-010-0000 16-11-110-010-0000 16-11-110-010-0000 16-11-110-010-0000 16-11-110-010-0000 16-11-110-010-0000 16-11-110-010-0000 16-11-110-010-0000 16-11-110-010-0000 16-11-110-010-0000 16-11-110-010-0000 16-11-110-010-0000 16-11-110-010-0000 16-11-110-010-0000 16-11-110-010-0000 16-11-110-010-0000 16-11-110-010-0000 16-11-110-010-0000 16-11-110-010-0000 16-11-110-010-0000 16-11-110-010-0000 16-11-110-010-0000 16-11-110-010-0000 16-11-110-010-0000 16-11-110-010-0000 16-11-110-010-0000 16-11-110-010-0000 16-11-110-010-0000 16-11-110-010-0000 16-11-110-010-0000 16-11-110-010-0000 16-11-110-010-0000 16-11-110-010-0000 16-11-110-010-0000000 16-11-110-010-00000000 16-11-110-010-0000000000 | 402 N SPRINGFIELD AVE 4124 W CHICAGO AVE 336 N HARDING AVE 370 N AVERS AVE 375 N AVERS AVE 3935 W ERIE ST 3962 W ERIE ST 3960 W ERIE ST 401 N HARDING AVE 404 N SPRINGFIELD AVE 410 N SPRINGFIELD AVE 411 N HARDING AVE 436 N HAMLIN AVE 436 N HAMLIN AVE 436 N HAMLIN AVE 451 N AVERS AVE 458 N HAMLIN AVE 518 N AVERS AVE 3918 W HURON ST 3910 W HURON ST 3910 W HURON ST 3937 W ONTARIO ST 916 N HARDING AVE 4944 W OHIO ST 344 N LOCKWOOD AVE 1000 N AVERS AVE 514 N AVERS AVE 514 N AVERS AVE 515 N OHIO ST 360 N SPRINGFIELD AVE 371 N PULASKI RD 371 N PULASKI RD 372 W OHIO ST 573 W ONTARIO ST 574 N OHIO ST 575 N CENTRAL AVE 575 N CE | Owned by City | POS-2 RS-3 CS-1 PMD 9 RS-3 RS-3 RS-3 RS-3 RS-3 RS-3 RS-3 RS-3 | 37 AUSTIN 37 HUMBOLDT PARK 37 WEST GARFIELD PARK 37 WEST GARFIELD PARK 38 WEST GARRIELD PARK 37 HUMBOLDT PARK 37 HUMBOLDT PARK 38 HUMBOLDT PARK 38 HUMBOLDT PARK 37 HUMBOLDT PARK 38 HUMBOLDT PARK 37 HUMBOLDT PARK 38 HUMBOLDT PARK 38 HUMBOLDT PARK 37 HUMBOLDT PARK 38 HUMBOLDT PARK 37 HUMBOLDT PARK 38 HUMBOLDT PARK 37 HUMBOLDT PARK 38 HUMBOLDT PARK 39 HUMBOLDT PARK 37 HUMBOLDT PARK 37 HUMBOLDT PARK 38 HUMBOLDT PARK 39 HUMBOLDT PARK 37 HUMBOLDT PARK 37 HUMBOLDT PARK 38 HUMBOLDT PARK 39 WEST GARFIELD PARK 37 HUMBOLDT PARK 38 HUMBOLDT PARK 39 HUMBOLDT PARK 30 WEST GARFIELD PARK 31 HUMBOLDT PARK 32 HUMBOLDT PARK 33 HUMBOLDT PARK 34 HUMBOLDT PARK 36 HUMBOLDT PARK 37 HUMBOLDT PARK 37 HUMBOLDT PARK 38 HUMBOLDT PARK 39 HUMBOLDT PARK 31 HUMBOLDT PARK 31 HUMBOLDT PARK 31 HUMBOLDT PARK 32 HUMBOLDT PARK 33 HUMBOLDT PARK 34 HUMBOLDT PARK 36 HUMBOLDT PARK 37 HUMBOLDT PARK 38 HUMBOLDT PARK 39 HUMBOLDT PARK 30 HUMBOLDT PARK 31 HUMBOLDT PARK 32 HUMBOLDT PARK 33 HUMBOLDT PARK 34 HUMBOLDT PARK 36 HUMBOLDT PARK 37 HUMBOLDT PARK 38 HUMBOLDT PARK 39 HUMBOLDT PARK 30 HUMBOLDT PARK 31 HU | Partially Verified Unverified Verified Verified Unverified Verified Verified Verified Verified Verified Verified Verified | 12/1/1998 - 12/1/1998 - 12/1/1998 - 12/1/1998 - 12/5/2003 - 12/5/2003 - 7/17/1998 - 4/3/1998 - 4/3/1998 - 3/1/1978 - 3/1/1978 - 3/1/1978 - 11/14/2005 - 8/29/2014 - 10/9/1998 - |
| 16-11-127-048-0000 16-03-429-031-0000 16-11-302-009-0000 16-11-302-009-0000 16-11-302-009-0000 16-11-108-015-0000 16-11-108-015-0000 16-11-108-015-0000 16-11-127-025-0000 16-11-127-025-0000 16-11-127-025-0000 16-11-127-019-0000 16-11-129-01-0000 16-11-129-01-0000 16-11-129-01-0000 16-11-129-024-0000 16-11-129-024-0000 16-11-129-024-0000 16-11-110-1041-0000 16-11-110-1041-0000 16-11-110-1041-0000 16-11-110-105-0000 16-11-110-105-0000 16-09-024-025-0000 16-09-024-025-0000 16-09-034-0000 16-11-101-0000 16-11-101-0000 16-11-101-0000 16-11-101-0000 16-11-101-0000 16-11-101-0000 16-11-101-0000 16-11-101-0000 16-11-101-0000 16-11-101-0000 16-11-101-0000 16-11-101-0000 16-11-101-0000 16-11-101-0000 16-11-101-0000 16-11-101-0000 16-11-101-0000 16-11-101-0000 16-11-101-00000 16-11-101-000000 16-11-101-0000000 16-11-101-0000000 16-11-101-003-00000 16-11-101-003-00000 16-09-212-013-0000 16-09-22-033-0000 16-09-22-033-0000 16-09-22-033-0000 16-09-22-033-0000 16-09-22-033-0000 16-09-22-033-0000 16-09-22-033-0000 16-09-22-033-0000 16-09-22-033-0000 16-09-22-033-0000 16-09-22-033-0000 16-01-33-34-04-017-0000 16-11-302-032-0000 16-11-302-032-0000 16-11-302-032-0000 | 402 N SPRINGFIELD AVE 4124 W CHICAGO AVE 336 N HARDING AVE 370 N AVERS AVE 375 N AVERS AVE 375 N AVERS AVE 3935 W ERIE ST 3962 W ERIE ST 3960 W ERIE ST 401 N HARDING AVE 404 N SPRINGFIELD AVE 410 N SPRINGFIELD AVE 417 N HARDING AVE 436 N HARDING AVE 436 N HARDING AVE 436 N HARDING AVE 436 N HARDING ST 3919 W HURON ST 3919 W HURON ST 3919 W HURON ST 3937 W ONTARIO ST 3937 W ONTARIO ST 3937 W ONTARIO ST 3937 W ONTARIO ST 3947 W ONTARIO ST 3948 W OHIO ST 344 N LOCKWODD AVE 1000 N AVERS AVE 514 N AVERS AVE 514 N AVERS AVE 514 N AVERS AVE 519 W OHIO ST 500 N OHIO ST 500 N AVERS AVE 514 N AVERS AVE 515 N CENTRAL RD 3937 P PULASKI RD 3937 W ONTARIO ST 3957 W CRIES ST 557 N CENTRAL AVE 3951 W ONTARIO ST 3957 W ERIE ST 557 N CENTRAL AVE 3951 W ONTARIO ST 3957 W ERIE ST 557 N CENTRAL AVE 3951 W ONTARIO ST 3952 W ERIE ST 557 N CENTRAL AVE 4316 W HURBEARD ST 3954 W CHICAGO AVE 4816 W HURBEARD ST 3942 W CHICAGO AVE 4815 N LARAMIE AVE 4918 W FERDINAND ST 3848 W LAKE ST 3860 W LAKE ST | Owned by City | POS-2 RS-3 RS-3 RS-3 RS-3 RS-3 RS-3 RS-3 RS-3 | 37 AUSTIN 37 HUMBOLDT PARK 37 HUMBOLDT PARK 37 WEST GARFIELD PARK 38 WEST GARFIELD PARK 37 WEST GARFIELD PARK 38 HUMBOLDT PARK 37 HUMBOLDT PARK 38 HUMBOLDT PARK 38 HUMBOLDT PARK 39 HUMBOLDT PARK 37 HUMBOLDT PARK 37 HUMBOLDT PARK 38 HUMBOLDT PARK 38 HUMBOLDT PARK 39 HUMBOLDT PARK 30 HUMBOLDT PARK 31 HUMBOLDT PARK 37 HUMBOLDT PARK 38 HUMBOLDT PARK 38 HUMBOLDT PARK 39 HUMBOLDT PARK 31 HUMBOLDT PARK 31 HUMBOLDT PARK 31 HUMBOLDT PARK 32 HUMBOLDT PARK 33 HUMBOLDT PARK 36 HUMBOLDT PARK 37 HUMBOLDT PARK 37 HUMBOLDT PARK 38 HUMBOLDT PARK 39 HUMBOLDT PARK 30 WEST GARFIELD PARK 31 HUMBOLDT PARK 32 HUMBOLDT PARK 33 HUMBOLDT PARK 34 HUMBOLDT PARK 36 HUMBOLDT PARK 37 HUMBOLDT PARK 38 HUMBOLDT PARK 39 HUMBOLDT PARK 31 HUMBOLDT PARK 31 HUMBOLDT PARK 31 HUMBOLDT PARK 32 HUMBOLDT PARK 33 HUMBOLDT PARK 34 HUMBOLDT PARK 35 HUMBOLDT PARK 36 HUMBOLDT PARK 37 HUMBOLDT PARK 38 HUMBOLDT PARK 39 HUMBOLDT PARK 30 HUMBOLDT PARK 31 HUMBOLDT PARK 31 HUMBOLDT PARK 31 HUMBOLDT PARK 32 HUMBOLDT PARK 33 HUMBOLDT PARK 34 HUMBOLDT PARK 36 HUMBOLDT PARK 37 HUMBOLDT PARK 38 HUMBOLDT PARK 39 HUMBOLDT PARK 30 HUMBOLDT PARK 31 HUMBOLD | Partially Verified Unverified Unverified Verified Unverified Verified Verified Verified Verified Verified Verified Verified | 12/1/1998 - 12/1/1998 - 12/1/1998 - 6/13/1987 - 12/5/2003 - 7/17/1998 - 7/17/1998 - 4/3/1998 - 3/1/1978 - 3/1/1978 - 11/14/2005 - 8/25/2014 - 10/9/1998 - 6/20/1978 - |

| | | | | | | =/+=/+000 |
|------------------------------------------|----------------------------------------------|------------------------------------|-----------------|---------------------------------------------|--------------------------------------|--------------|
| 16-11-300-027-0000 16-11-302-011-0000 | 346 N HARDING AVE 364 N AVERS AVE | Owned by City - Owned by City - | PMD 9 RS-3 | 37 WEST GARFIELD PARK 37 WEST GARFIELD PARK | Verified Unverified - | 7/17/1998 - |
| 16-11-111-024-0000 | 652 N SPRINGFIELD AVE | Owned by City - | RS-3 | 37 HUMBOLDT PARK | Unverified - | - |
| 16-11-126-021-0000 | 414 N HARDING AVE | Owned by City - | RS-3 | 37 HUMBOLDT PARK | Unverified - | - |
| 16-11-127-020-0000 | 413 N HARDING AVE | Owned by City - | RS-3 | 37 HUMBOLDT PARK | Unverified - | - |
| 16-11-126-020-0000 | 416 N HARDING AVE | Owned by City - | RS-3 | 37 HUMBOLDT PARK | Unverified - | - |
| 16-11-126-019-0000 | 418 N HARDING AVE | Owned by City - | RS-3 | 37 HUMBOLDT PARK | Unverified - | - |
| 16-11-129-035-0000 | 428 N HAMLIN AVE | Owned by City - | RT-4 | 37 HUMBOLDT PARK | Unverified - | - |
| 16-11-129-033-0000 | 432 N HAMLIN AVE | Owned by City - | RT-4 | 37 HUMBOLDT PARK | Unverified - | - |
| 16-11-119-036-0000 | 522 N SPRINGFIELD AVE | Owned by City - | RS-3 | 37 HUMBOLDT PARK | Unverified - | - |
| 16-11-112-001-0000 | 3859 W HURON ST | Owned by City - | RS-3 C1-1 | 37 HUMBOLDT PARK | Unverified - Unverified - | - |
| 16-11-101-008-0000 16-11-102-001-0000 | 3907 W CHICAGO AVE 3853 W CHICAGO AVE | Owned by City - Owned by City - | C1-1 C1-1 | 37 HUMBOLDT PARK 37 HUMBOLDT PARK | Unverified - | - |
| 16-11-112-047-0000 | 3838 W OHIO ST | Owned by City - | RS-3 | 37 HUMBOLDT PARK | Unverified - | - |
| 16-02-325-044-0000 | 815 N PULASKI RD | Owned by City - | B3-1 | 37 HUMBOLDT PARK | Unverified - | _ |
| 16-09-102-030-0000 | 5414 W HURON ST | Owned by City - | RS-3 | 37 AUSTIN | Unverified - | - |
| 16-04-414-029-0000 | 1020 N CICERO AVE | Owned by City - | C1-1 | 37 AUSTIN | Unverified - | - |
| 16-09-214-043-0000 | 650 N LAMON AVE | Owned by City - | RS-3 | 37 AUSTIN | Partially Verified - | - |
| 16-09-230-017-0000 | 4915 W HUBBARD ST | Owned by City - | RS-3 | 37 AUSTIN | Unverified - | = |
| 16-03-419-020-0000 | 4209 W WALTON ST | Owned by City - | RS-3 | 37 HUMBOLDT PARK | Unverified - | = |
| 16-09-207-020-0000 | 4846 W HURON ST | Owned by City - | RS-3 | 37 AUSTIN | Unverified - | - |
| 16-04-400-042-0000 | 5139 W DIVISION ST | Owned by City - | B3-1 | 37 AUSTIN | Unverified - | - |
| 13-33-309-009-0000 | 1830 N LATROBE AVE | Owned by City - | M1-1 | 37 AUSTIN | Unverified - | = |
| 16-09-221-008-0000 | 4837 W OHIO ST | Owned by City - | RS-3 | 37 AUSTIN | Unverified - | - |
| 16-09-230-011-0000 | 4931 W HUBBARD ST | Owned by City - | RS-3 | 37 AUSTIN | Unverified - | - |
| 16-09-216-012-0000 | 531 N LARAMIE AVE | Owned by City - | RS-3 | 37 AUSTIN | Partially Verified - | = |
| 16-09-212-002-0000 16-09-230-010-0000 | 4853 W HURON ST 4933 W HUBBARD ST | Owned by City - Owned by City - | RS-3 RS-3 | 37 AUSTIN 37 AUSTIN | Unverified - Unverified - | - |
| 16-03-312-023-0000 | 909 N CICERO AVE | Owned by City - | M1-2 | 37 AUSTIN | Partially Verified - | |
| 16-09-116-042-0000 | 546 N LOCKWOOD AVE | Owned by City - | RS-3 | 37 AUSTIN | Unverified - | _ |
| 16-09-116-046-0000 | 543 N LONG AVE | Owned by City - | RS-3 | 37 AUSTIN | Unverified - | - |
| 16-09-229-016-0000 | 4815 W FERDINAND ST | Owned by City - | RS-3 | 37 AUSTIN | Unverified - | - |
| 16-04-326-010-0000 | 822 N PINE AVE | Owned by City - | RS-3 | 37 AUSTIN | Unverified - | - |
| 16-09-221-033-0000 | 4816 W RACE AVE | Owned by City - | RS-3 | 37 AUSTIN | Unverified - | = |
| 16-09-208-006-0000 | 639 N LARAMIE AVE | Owned by City - | RS-3 | 37 AUSTIN | Unverified - | - |
| 16-09-228-006-0000 | 4943 W FERDINAND ST | Owned by City - | RS-3 | 37 AUSTIN | Unverified - | = |
| 16-09-226-017-0000 | 403 N LECLAIRE AVE | Owned by City - | RS-3 | 37 AUSTIN | Unverified - | - |
| 16-09-221-021-0000 | 4850 W RACE AVE | Owned by City - | RS-3 | 37 AUSTIN | Partially Verified - | - |
| 16-09-228-007-0000 | 4941 W FERDINAND ST | Owned by City - | RS-3 | 37 AUSTIN | Unverified - | = |
| 16-09-231-005-0000 | 4847 W HUBBARD ST | Owned by City - | RS-3 | 37 AUSTIN | Unverified - | = |
| 16-09-227-020-0000 | 438 N LAVERGNE AVE | Owned by City - | RS-3 | 37 AUSTIN | Unverified - | = |
| 16-09-302-026-0000 | 5404 W FULTON ST | Owned by City - | RS-3 | 37 AUSTIN | Partially Verified - | - |
| 16-04-421-019-0000 | 4901 W WALTON ST | Owned by City - | RS-3 | 37 AUSTIN | Unverified - | - |
| 16-09-221-032-0000 | 4820 W RACE AVE | Owned by City - | RS-3 RS-2 | 37 AUSTIN | Unverified - | = |
| 16-04-305-012-0000 16-09-230-020-0000 | 1121 N LOREL AVE 4909 W HUBBARD ST | Owned by City - Owned by City - | RS-3 | 37 AUSTIN 37 AUSTIN | Unverified - Unverified - | - |
| 16-09-231-006-0000 | 4845 W HUBBARD ST | Owned by City - | RS-3 | 37 AUSTIN | Unverified - | |
| 16-09-117-040-0000 | 554 N LARAMIE AVE | Owned by City - | RS-3 | 37 AUSTIN | Unverified - | _ |
| 16-02-309-032-0000 | 1004 N HARDING AVE | Owned by City - | RS-3 | 37 HUMBOLDT PARK | Unverified - | - |
| 16-09-230-008-0000 | 4939 W HUBBARD ST | Owned by City - | RS-3 | 37 AUSTIN | Unverified - | - |
| 16-02-326-039-0000 | 3912 W CHICAGO AVE | Owned by City - | B3-1 | 37 HUMBOLDT PARK | Unverified - | = |
| 16-09-221-020-0000 | 4852 W RACE AVE | Owned by City - | RS-3 | 37 AUSTIN | Unverified - | - |
| 16-04-313-023-0000 | 1040 N LOCKWOOD AVE | Owned by City - | RS-2 | 37 AUSTIN | Unverified - | - |
| 16-09-222-011-0000 | 4929 W RACE AVE | Owned by City - | RS-3 | 37 AUSTIN | Unverified - | - |
| 16-09-220-018-0000 | 4915 W OHIO ST | Owned by City - | RS-3 | 37 AUSTIN | Unverified - | - |
| 16-09-218-033-0000 | 526 N LAWLER AVE | Owned by City - | RS-3 | 37 AUSTIN | Unverified - | - |
| 16-02-326-008-0000 | 839 N HARDING AVE | Owned by City - | RS-3 | 37 HUMBOLDT PARK | Unverified - | = |
| 16-09-301-008-0000 | 323 N PINE AVE | Owned by City - | RS-3 | 37 AUSTIN | Unverified - | - |
| 16-09-221-026-0000 | 4836 W RACE AVE | Owned by City - | RS-3 | 37 AUSTIN | Partially Verified - | - |
| 16-04-400-008-0000 | 5137 W DIVISION ST | Owned by City - Owned by City - | B3-1 | 37 AUSTIN | Unverified - Unverified - | - |
| 16-03-430-028-0000 16-09-207-023-0000 | 824 N KEYSTONE AVE 4838 W HURON ST | Owned by City - | RS-3 RS-3 | 37 HUMBOLDT PARK 37 AUSTIN | Unverified - | = |
| 16-09-119-015-0000 | 5324 W FERDINAND ST | Owned by City - | RS-3 | 37 AUSTIN | Unverified - | _ |
| 16-04-325-002-0000 | 5467 W IOWA ST | Owned by City - | RS-2 | 37 AUSTIN | Unverified - | = |
| 16-04-428-008-0000 | 4839 W IOWA ST | Owned by City - | RS-3 | 37 AUSTIN | Unverified - | - |
| 16-02-310-001-0000 | 1055 N HARDING AVE | Owned by City - | RS-3 | 37 HUMBOLDT PARK | Partially Verified - | - |
| 16-04-130-043-0000 | 5400 W DIVISION ST | Owned by City - | B3-1 | 37 AUSTIN | Unverified - | - |
| 16-09-222-023-0000 | 4954 W FERDINAND ST | Owned by City - | RS-3 | 37 AUSTIN | Unverified - | - |
| 16-09-113-023-0000 | 646 N LARAMIE AVE | Owned by City - | RS-3 | 37 AUSTIN | Unverified - | - |
| 16-09-120-019-0000 | 5248 W FERDINAND ST | Owned by City - | RS-3 | 37 AUSTIN | Unverified - | - |
| 16-09-216-014-0000 | 527 N LARAMIE AVE | Owned by City - | RS-3 | 37 AUSTIN | Unverified - | = |
| 16-04-422-033-0000 | 4818 W IOWA ST | Owned by City - | RS-3 | 37 AUSTIN | Partially Verified - | |
| 13-18-409-081-0000 13-18-409-006-0000 | 4015 N OAK PARK AVE 6610 W IRVING PARK RD | Owned by City - | PD 1390 C2-1 | 38 DUNNING 38 DUNNING | Partially Verified Unverified - | 11/14/2008 - |
| | | Owned by City - Owned by City Y | | 39 NORTH PARK | | - |
| 13-02-300-010-8001 13-11-403-058-0000 | 3601 W PETERSON AVE 3411 W FOSTER AVE | Owned by City Y Owned by City - | PD 184 B1-2 | 39 NORTH PARK | Unverified - Unverified - | - |
| 13-01-311-013-0000 | 5900 N LINCOLN AVE | Owned by City - | RM-5 | 40 WEST RIDGE | Partially Verified - | - |
| 13-01-311-011-0000 | 5906 N LINCOLN AVE | Owned by City - | RM-5 | 40 WEST RIDGE | Partially Verified - | = |
| 13-01-311-010-0000 | 5910 N LINCOLN AVE | Owned by City - | RM-5 | 40 WEST RIDGE | Partially Verified - | - |
| 13-01-311-012-0000 | 5904 N LINCOLN AVE | Owned by City - | RM-5 | 40 WEST RIDGE | Partially Verified - | - |
| 17-03-229-007-0000 | 10 E CHICAGO AVE | Owned by City - | DX-12 | 42 NEAR NORTH SIDE | Unverified - | - |
| 16-16-104-023-0000 | 53 W MONROE ST | Owned by City - | PD 176 | 42 LOOP | Unverified - | = |
| 16-12-323-028-0000 | 134 W LAKE ST | Owned by City - | PD 297 | 42 LOOP | Unverified - | = |
| 16-12-323-029-0000 | 128 W LAKE ST | Owned by City - | PD 297 | 42 LOOP | Unverified - | - |
| 17-03-229-006-0000 | 10 E CHICAGO AVE | Owned by City - | DX-12 | 42 NEAR NORTH SIDE | Unverified - | = |
| 17-09-335-002-0000 | 421 W WASHINGTON ST | Owned by City - | PD PC 16 | 42 NEAR WEST SIDE | Unverified - | - |
| 17-16-226-008-0000 | 308 S WACKER DR | Owned by City - | DC-16 | 42 LOOP | Unverified - | - |
| 17-09-337-020-0000 | 2 W MADISON ST | Owned by City - | DX-16 | 42 LOOP | Partially Verified - | - |
| 20-10-119-002-0000 | 507 S WABASH AVE | Owned by City - | PD 1144 | 42 LOOP | Partially Verified - | - |
| 17-10-135-016-0000 14-33-132-031-0000 | 229 N STATE ST 2067 N LINCOLN AVE | Owned by City - | DX-16 PD 95 | 42 LOOP 43 LINCOLN PARK | Partially Verified - Unverified - | - |
| 14-33-132-031-0000 14-33-318-055-0000 | 516 W EUGENIE ST | Owned by City - Owned by City - | PD 95 RM-5 | 43 LINCOLN PARK 43 LINCOLN PARK | Partially Verified - | - |
| 14-33-318-055-0000 | 940 W ADDISON ST | Owned by City - | B3-3 | 44 LAKE VIEW | Partially Verified - | - |
| 14-20-324-024-0000 | 1501 W SCHOOL ST | Owned by City Y | RT-3.5 | 44 LAKE VIEW | Partially Verified - | |
| 14-20-323-076-0000 | 1225 W HENDERSON ST | Owned by City - | RT-3.5 | 44 LAKE VIEW | Unverified - | - |
| 13-16-106-039-0000 | 5201 W LAWRENCE AVE | Owned by City - | PD 1364 | 45 PORTAGE PARK | Unverified - | - |
| 13-09-332-001-0000 | 4837 N LIPPS AVE | Owned by City Y | B3-2 | 45 JEFFERSON PARK | Verified | 6/30/1905 - |
| 13-33-408-001-0000 | 5159 N MONITOR AVE | Owned by City - | RS-2 | 45 JEFFERSON PARK | Unverified - | - |
| 14-08-414-040-0000 | 1125 W LAWRENCE AVE | Owned by City Y | B3-5 | 46 UPTOWN | Verified | 1/10/1955 - |
| 14-08-414-039-0000 | 4819 N BROADWAY | Owned by City Y | B3-5 | 46 UPTOWN | Verified | 1/27/1954 - |
| 14-18-402-054-0000 | 4222 N RAVENSWOOD AVE | Owned by City - | RS-3 | 47 NORTH CENTER | Verified | 11/26/1996 - |
| | | | | | | |

| 14-05-322-013-0000 | 5700 N RIDGE AVE | Owned by City | - | B1-2 | 48 EDGEWATER | Unverified - | - |
|--------------------|-----------------------|---------------|---|------|----------------|----------------------|---|
| 11-30-404-024-0000 | 7500 N ASHLAND AVE | Owned by City | - | C1-3 | 49 ROGERS PARK | Unverified - | - |
| 11-32-404-004-0000 | 1045 W ALBION AVE | Owned by City | - | RS-1 | 49 ROGERS PARK | Unverified - | - |
| 11-32-404-006-0000 | 1041 W ALBION AVE | Owned by City | - | RS-1 | 49 ROGERS PARK | Unverified - | - |
| 11-31-212-009-0000 | 1721 W GREENLEAF AVE | Owned by City | Υ | RT-4 | 49 ROGERS PARK | Partially Verified - | - |
| 11-32-400-034-0000 | 1054 W COLUMBIA AVE | Owned by City | - | RT-4 | 49 ROGERS PARK | Unverified - | - |
| 11-32-404-005-0000 | 1043 W ALBION AVE | Owned by City | - | RS-1 | 49 ROGERS PARK | Unverified - | - |
| 11-32-404-007-0000 | 1039 W ALBION AVE | Owned by City | - | RS-1 | 49 ROGERS PARK | Unverified - | - |
| 11-30-205-003-0000 | 1816 W JUNEWAY TER | Owned by City | - | C2-3 | 49 ROGERS PARK | Partially Verified - | - |
| 11-32-400-016-0000 | 1049 W PRATT BLVD | Owned by City | - | RT-4 | 49 ROGERS PARK | Partially Verified - | - |
| 10-25-316-022-0000 | 7201 N KEDZIE AVE | Owned by City | - | B1-1 | 50 WEST RIDGE | Unverified - | - |
| 10-36-228-040-0000 | 2602 W PRATT BLVD | Owned by City | - | RS-3 | 50 WEST RIDGE | Unverified - | - |
| 10-36-424-033-0000 | 6435 N CALIFORNIA AVE | Owned by City | Υ | B3-2 | 50 WEST RIDGE | Unverified - | - |
| 10-36-228-041-0000 | 2600 W PRATT BLVD | Owned by City | - | RS-3 | 50 WEST RIDGE | Unverified - | - |
| 10-36-325-011-0000 | 6444 N FRANCISCO AVE | Owned by City | - | RT-4 | 50 WEST RIDGE | Unverified - | - |
| | | | | | | | |
| | | | | | | | |



DEPARTMENT OF PLANNING AND DEVELOPMENT CITY OF CHICAGO

MEMORANDUM

To: The Honorable Pat Dowell

Chairman, Committee on the Budget and Government Operations

From: Maurice D. Cox

Commissioner

Department of Planning and Development

CC: Tiffany Sostrin

Mayor's Office of Intergovernmental Affairs

Date: November 12, 2019

Re: Request for Information from Annual Appropriation Committee Hearing

ID#: 54-20 NOF

The attached information is in response to questions posed at our department's hearing on November 7, 2019 to discuss the proposed 2020 budget.

Chairman Dowell asked for a list of NOF grants by ward with status.

Please see attached.

As always, please let me know if you have any further questions.

NOF - List of Awardees

As of: 11/12/2019

| Ward | Business Name | Address | Project Description | , | Total NOF Grant | Class | Current Status | Reason for Withdrawal |
|------|--------------------------------------------|-----------------------------------------------------------------------|---------------------------------------------------------------------------------------------------------------------------------------------------------------------------------------------------------|----|-----------------|------------------|-----------------------|----------------------------------------------------------------------------------------------|
| 3 | Gallery Guichard, LLC | 446-50 E. 47th St. | Acquire vacant lot and renovate it for new sculpture garden | \$ | 15,000.00 | Small Round I | COMPLETED | |
| 3 | Shawn Michelle's Churned | 56 E. 47th St. | gut rehab/"from the studs" build-out of a storefront for an ice cream parlor | \$ | 62 259 00 | | | |
| 3 | Homemade Ice cream, Inc. | 30 E. 47th St. | and warm pie pantry (Desert Bar) | Þ | 63,358.00 | Small Round I | COMPLETED | |
| | , | 78 E. 47th St. | Complete renovation/build-out of a storefront for coffee shop functionality | \$ | 74,750.00 | Small Round I | COMPLETED | |
| 3 | Bronzeville Culinary Kitchens, | 436 E 47th St | Buildout of new shared commercial kitchen and events facility to support | \$ | 250,000.00 | | | |
| | Inc. | 130 L 17th St | new and existing food-based small businesses. | Ψ | 250,000.00 | Small Round II B | PRE-DEVELOPMENT | |
| 3 | GN Bank | 4619 S. King Drive | Renovations for a the only remaining black-owned, community bank in Chicago, the successor to ISF. | \$ | 50,850.00 | Small Round III | PRE-DEVELOPMENT | |
| 3 | Julian and Jonathan Mickelson | 363 - 365 E 51st St | Redevelopment of vacant ground floor commercial units to provide move-in ready restaurant space to restauranteurs. | \$ | 250,000.00 | Small Round II B | PRE-DEVELOPMENT | |
| 3 | Peach's on 47th, Inc. | 4652 S King Dr. | Restaurant | \$ | 400,000.00 | Large Round II | PRE-DEVELOPMENT | |
| 3 | South Side Community Art Cente | 3831 S Michigan Ave | Comprehensive building restoration for City landmark building that is home to a longstanding arts and culture organization. | \$ | 250,000.00 | Small Round II B | PRE-DEVELOPMENT | |
| 3 | | 335 E. 51st St. | Buildout for minority/woman-owned start-up vegan café with a library theme. They will create a "lending library" wall of books for customers. | \$ | 54,600.00 | Small Round III | PRE-DEVELOPMENT | |
| | Bolat African Cuisine dba Iyanze Bronze | 308 E. 51st St. | Restaurant buildouit for 2nd location for Nigerian cafeteria style restaurant in Bronzeville Cookin' building. | \$ | 101,124.00 | Small Round I | UNDER CONSTRUCTION | |
| 3 | Bronzeville Salon Suites, LLC | 80 E. Pershing Rd. | Office space / Beauty Professionals Incubator | \$ | 720,334.00 | Large Round I | UNDER CONSTRUCTION | |
| 3 | 13th Flow, LLC | 30 W. Garfield Blvd. | Renovations to an existing fitness facility serving the Washington park community. | \$ | 45,500.00 | Small Round III | | Withdrew due to site control issues |
| 3 | 57th Street Bookcase LLC | 4130 S. Wabash Ave. | Buildout of new HQ for a direct-to-consumer furniture maker with a contemporary-modern aesthetic. The building will be used for production space, gallery space and event space. | \$ | 250,000.00 | Small Round III | | Withdrew due to business decision to focus on the relocation of their manufacturing facility |
| 3 | Metropolitan Premier Grocery | 56 E. 47th St. | Buildout of new grocery store to service Rosenwald tenants and local community. | \$ | 110,500.00 | Small Round II B | | Withdrew due to business issues |
| 4 | | 1000 E. 43rd St.; 926 - 28 E. 43rd St.; 1001 - 1005 E. 43rd St. | Façade improvements to multi-unit commercial property and development of new parking serving local businesses. | \$ | 228,800.00 | Small Round II B | PRE-DEVELOPMENT | |
| 4 | The Grove on Cottage | 4528 S Cottage Grove Ave | Office Space / Mixed-Use | \$ | 1,500,000.00 | Large Round II | PRE-DEVELOPMENT | |
| 4 | Nut'n'Egg Bakery and Catering, LLC | 900 E. 47th Street | Restaurant buildout for former home-based bakery (22 years in business), creation of brick and mortar café that serves breakfast and lunch fare with local hiring goals. | \$ | 110,648.85 | Small Round I | | Withdrew due to site control issues |
| 4 | Little Black Pearl Workshop, Inc. | 1060 E 47th St | Applicant wants to do an interior buildout of her building to accommodate a non-profit restaurant. Work items include ventilation, plumbing, and others. | \$ | 76,050.00 | Small Round II A | UNDER CONSTRUCTION | |
| 5 | Annie B. Jones Community Services Inc. | 1818 E. 71st St. | Building renovations for arts and culture organization including the buildout of a 125-seat black box theatre. | \$ | 118,950.00 | Small Round III | PRE-DEVELOPMENT | |
| 5 | 7 ONE STREET | 2311 - 13 E. 71st St. | Buildout for casual dining restaurant and bar that pays homage to neighborhood history. They will serve comfort food with a modern twist and name menu items after prominent neighborhood Street names. | \$ | 50,000.00 | Small Round III | UNDER CONSTRUCTION | - |

| 5 | Give Me Some Sugah | 2234 E. 71st St. | Renovations to existing local bakery to increase commercial kitchen | \$ 12 | 2,805.00 | Small Round III | PRE-DEVELOPMENT |
|---|--------------------------------------------------------------|--------------------------------------------------------|----------------------------------------------------------------------------------------------------------------------------------------------------------------------------------------------------------------------------------|--------|----------|------------------|----------------------------------|
| 5 | Harvest18, LLC | 2100 E. 71st St. | Buildout for new food hall, incubator and business accelerator. | \$ 110 | 0,000.00 | | PRE-DEVELOPMENT PRE-DEVELOPMENT |
| 5 | Healthfinity & Beyond, LLC., dba M&R Prescription Center | 1959 E 71st St | Improve store visibility, improve security and modernize the exterior and internal storefront. New illuminated store sign, new black store front, new security system, new flooring, finish, and new half walls at display area. | \$ 1: | 5,000.00 | | PRE-DEVELOPMENT |
| 5 | Jeffery Java and Old Fashioned Donuts | 1951 E 71st St | Buildout of start-up coffee shop and café featuring local favorit Old Fashioned Donuts. | \$ 250 | 0,000.00 | Small Round II B | PRE-DEVELOPMENT |
| 5 | The Foodies Spot (formerly Rock the Islands Café) | 7114 S. Yates Blvd. | Buildout for a start-up restaurant that will feature fare inspired by Jamaican, Haitian, and Cuban cuisines. | \$ 59 | 9,475.00 | Small Round III | PRE-DEVELOPMENT |
| 5 | | 6948 S. Stony Island Ave. | Building renovations for a start-up paint and decorating products retailer. | \$ 90 | 0,870.00 | Small Round III | PRE-DEVELOPMENT |
| 5 | Full Video Production Services, Inc. | 2226 E. 71st St. | Acquisition of an adjacent lot and renovations to an existing video production service business. | \$ 250 | 0,000.00 | Small Round III | PRE-DEVELOPMENT |
| 5 | Urban Core, Inc. | 1840 E. 71st St. | Buildout to accommodate four new health-focused businesses including yoga studio. | \$ 23: | 5,599.00 | Small Round III | PRE-DEVELOPMENT |
| 6 | A2 Express, Inc. | 6901 - 09 S. Wentworth Ave. / 141 - 147 W. 69th St. | Buildout and renovations for multi-tenant commercial property. | \$ 250 | 0,000.00 | Small Round III | PRE-DEVELOPMENT |
| 6 | Calahan Funeral Home | 7046 S Halsted St | Expansion of an existing funeral home with a building addition and new parking. | \$ 250 | 0,000.00 | Small Round II B | PRE-DEVELOPMENT |
| 6 | Chicago Army & Lou's | 416-24 E 75th St | Applicant wants to renovate the building to include patio dining, wifi, second floor additions including a cigar lounge and rooftop diing, and other modifications. They will host live music and specials. | \$ 150 | 0,000.00 | Small Round II A | PRE-DEVELOPMENT |
| 6 | Constance Simms Kincaid dba 5 Loaves too Eatery | 405 E. 75th St. | Rehab and expansion of established neighborhood restaurant that will allow them to grow into adjacent storefront, increase capacity and improve efficiency. | \$ 21 | 1,602.30 | Small Round III | PRE-DEVELOPMENT |
| 6 | EEM, Inc. dba Cultural Refresh Internet Café | 352 E 71st St | Buildout for new restaurant Doughboy's specializing in soul food and other specialty items. | \$ 6 | 1,750.00 | Small Round II B | PRE-DEVELOPMENT |
| 6 | Frances Wilson Mitchell, Inc. dba Frances Cocktail Lounge | 307 E. 75th St. | Expansion of longstanding neighborhood tavern with an all seasons back patio and expansion of kitchen. | \$ 5. | 5,267.65 | Small Round III | PRE-DEVELOPMENT |
| 6 | Jas Family Support Services / Stewart Music Emporium | 212 E. 79th St. | Buildout for start-up music store that offers rentals, music lessons and rehearsal space. | \$ 162 | 2,678.63 | Small Round III | PRE-DEVELOPMENT |
| 6 | Kusanya Café Inc | 823 W. 69th St. | Renovations to neighborhood café and adjacent space to allow for an expansion where they will offer wellness and yoga classes. | \$ 5: | 5,250.00 | Small Round III | PRE-DEVELOPMENT |
| 6 | Nubian Nation Inc dba Nubian Nation Greek Boutique | 7525 S. Vincennes Ave. | Beautification of an existing retailer/distributor (e-commerce business) of merchandise for black Greek letter organizations. They have been in business at this location for 18 years. | \$ 90 | 0,735.00 | Small Round III | PRE-DEVELOPMENT |
| 6 | Party Wheelz, LLC dba Party Wheelz | | Acquisition and buildout for start-up event space focused on birthdays for ages 3 - 12. Kids will be able to drive high-end brand electric cars that can be remotely controlled by parents. | \$ 13. | 2,184.00 | Small Round III | PRE-DEVELOPMENT |
| 6 | The Woodshop Art Gallery | 441 E. 75th St. | Renovations to update longstanding community anchor art gallery, custom cabinetry maker and frame shop. The Woodhsop has been serving the South Side for over 40 years. | \$ 4. | 5,175.00 | | PRE-DEVELOPMENT |
| 6 | Tracie Starling | 407 E 75th St | Focusing on improvements to the façade, the owner seeks to make the building more aesthetically pleasing. Work items include tuck-pointing, HVAC, and others. | \$ 159 | 9,000.00 | Small Round II A | PRE-DEVELOPMENT |

| | 1 | T | T | 1 | | | T | |
|---|---------------------------------------------------------------------------------------------------|---------------------------|-------------------------------------------------------------------------------------------------------------------------------------------------------------------------------------------------------------|----|--------------|------------------|-----------------------|-------------------------------------|
| 6 | Original Soul Vegetarian | 203 E 75th St. | Purchase and rehabilitate 3-unit contiguous existing restaurant to modernize it. Looking to purchase from landlord and do a complete rehab. | \$ | 200,000.00 | Small Round I | UNDER CONSTRUCTION | |
| 6 | Marlon Alford dba Marlon's Chicken, Inc. | 602 E 75th St | Building upgrades to a neighborhood eatery specializing in chicken. | \$ | 37,250.00 | Small Round II B | WITHDREW | Withdrew due to business issues |
| 7 | South Shore Brew | 1745 E. 71st Street | Buildout coffee shop that service breakfast and brunch fare with fresh smoothies and other high quality drinks. | \$ | 58,955.00 | Small Round I | COMPLETED | |
| 7 | Majani Food Emporium, dba Majani | 7355 S. Exchange Ave. | Buildout of a commissary kitchen and corporate offices for a growing vegan restaurant and catering company. | \$ | 159,250.00 | Small Round II B | PRE-DEVELOPMENT | |
| 7 | Sisters in Cinema | 2310 E 75th St. | Purchase and rehab property for new home of film making studio focused on African American history; will provide educational programming. | \$ | 98,500.00 | Small Round I | PRE-DEVELOPMENT | |
| 7 | Unearthed, LLC dba The Quarry Event Center | 2423 E. 75th St. | Renovations (plumbing, walls/roofing, windows, flooring, painting) to existing events center/food hub facility for USDA certified food hub that incubates mico foodbusinesses in shared commercial kitchen. | \$ | 30,000.00 | Small Round I | PRE-DEVELOPMENT | Project Issues |
| 7 | Professional Traditions, LLC dba The New Look Restaurant | 2546 E. 83rd Street | Rehab of existing sit-down restaurant that hires local with new façade, skylights, electrical updates, and new back patio for outdoor seating. | \$ | 40,000.00 | Small Round I | TERMINATED | Withdrawal due to scofflaw issues |
| 7 | Chef Sara's Café | 7201 S. Exchange Ave. | Renovations to existing local café to increase efficiency and improve customer dining area. | \$ | 53,300.00 | Small Round III | WITHDREW | Withdrew due to business decision. |
| 7 | Digital Factory Technologies | 7400 S. Stony Island Ave. | Leasehold improvements including façade and Cat 6e wiring for marketing- tech company that develops geo-location technology (mobile app); committed to local hiring and workforce development work. | \$ | 150,000.00 | Small Round I | WITHDREW | Withdrew due to site control issues |
| 7 | South Shore Chamber of Commer | 1735 E. 71st St. | Buildout for South Shore Chamber of commerce led arts-focused retail incubator to support local artisans. | \$ | 39,563.55 | Small Round III | WITHDREW | Withdrew due to site control issues |
| 8 | Essential Elements - Chicago, Ltd. | 1640 E 87th St | Applicant is a recent SBIF awardee. They have new façade and HVAC. Complete replacement of roof. Replace flooring of sales floor. | \$ | 22,500.00 | Small Round II A | COMPLETED | |
| 8 | Mikkey's Retro Grill | 8126 S. Stony Island Ave. | Rehab building and lot to convert the formerly retail space into 2nd location of Mikkey's Retro Grill (Hyde Park). | \$ | 81,250.00 | Small Round I | COMPLETED | |
| 8 | American Antwan Corporation (Huddle House) | 9401 S. Stony Island Ave. | Restaurant | \$ | 1,100,000.00 | Large Round II | PRE-DEVELOPMENT | |
| 8 | Civic Commons - St. Laurence | 1341-53 E. 72nd Street | Arts / Business Incubator | \$ | 1,600,000.00 | Large Round II | PRE-DEVELOPMENT | |
| 8 | Education & Entertainment, Inc. dba Nipsey's Restaurant & Bar | 9156 S. Stony Island Ave. | Buildout for a start-up southern-style restaurant with 90s theme. | \$ | 95,875.00 | Small Round III | PRE-DEVELOPMENT | |
| 8 | Faye, LLC | 1200 E. 79th St. | Buildout of The Woodlawn, a start-up café and restaurant pop up space and an adjacent office incubator space used for community oriented educational classes. | \$ | 65,000.00 | Small Round II B | PRE-DEVELOPMENT | |
| 8 | Karry Young Development | 1310 E. 75th St. | Buildout for new events venue/banquet hall and a cigar lounge. The project includes a rooftop patio. | \$ | 250,000.00 | Small Round III | PRE-DEVELOPMENT | |
| 8 | M & M Realty LLC | 1701 E. 75th St. | Complete redevelopment of a vacant former carwash for a multi-tenant retail strip to accommodate a new coffee shop and other commercial uses. | \$ | 250,000.00 | Small Round III | PRE-DEVELOPMENT | |
| 8 | The Law Office of Theodore London | 1718 E 87th St | Expansion of existing law practice into an adjacent storefront to support growing business. | \$ | 221,000.00 | Small Round II B | PRE-DEVELOPMENT | |
| 8 | Trinity 95th & Cottage Grove Planned Community Development Series, LLC dba IMANI VILLAGE | 901 E. 95th St. | Buildout of commercial tenant spaces within Imani Village project for a pharmacy, produce market and coffee shop all tenants will have a health focus. | \$ | 219,000.46 | Small Round III | PRE-DEVELOPMENT | |
| 8 | Turner and Tubman, Inc. dba Heritage Café | 8120 S Stony Island | Acquisition and renovations to new (8-months old) neighborhood café owned and operated by a husband and wife. | \$ | 193,450.00 | Small Round III | PRE-DEVELOPMENT | |

| | T | 1 | T | 1 | | T | T | 1 |
|----|--------------------------------------------------------------|--------------------------------|--------------------------------------------------------------------------------------------------------------------------------------------------------------------------------------------------------------------------------------------------------------------------------------------------------------------------------------------------------------------------------------------------------------------------------------------------------------------|----|--------------|------------------|-----------------------|---------------------------------------------------------|
| 8 | Waldron Property Solutions LLC | 9017 S. Cottage Grove | Acquisition and buildout of office space for a general contracting firm. | \$ | 242,450.00 | Small Round III | PRE-DEVELOPMENT | |
| 8 | Mana Gourmet Foods | 942-44 E 79th St | Build out for a start-up café and desert shop that serves an innovative and locally made product. | \$ | 162,500.00 | Small Round II B | PRE-DEVELOPMENT | |
| 8 | Majestic Florist | 8145 S. Cottage Grove | Exterior and interior rehab/overhaul of existing floral shop to make the building more attractive to local residents. | \$ | 150,000.00 | Small Round I | TERMINATED | Withdrawal due to financing issues |
| 8 | Kenwood Dental Group | 1335 E. 87th Street | Renovations and modernization of an existing dental practice. | \$ | 123,863.00 | Small Round II B | UNDER CONSTRUCTION | |
| 8 | Strawberry Café | 1652 E 79th St | Start-up a new restaurant specializing in breakfast that will have great customer servie and cater to the community inleuding hosting events such as business meetings, birthday parties and senior citizen gatherings. Expect to do btw \$100 - \$120K on a monthly basis. | \$ | 250,000.00 | Small Round II A | UNDER CONSTRUCTION | |
| 9 | A.P. Inc. dba AP Deli | 10756-58 S Michigan Ave | Façade and storefront improvements to original location of AP Deli and buildout for a barbershop in an adjacent tenant space. | \$ | 119,600.00 | Small Round II B | PRE-DEVELOPMENT | |
| 9 | Cup O' Joe Coffee LLC - Veteran Roasters | 626 East 111th Street | Retail / Tap Room | \$ | 2,000,000.00 | Large Round II | PRE-DEVELOPMENT | |
| 9 | National Park Foundation | 11057 S. Cottage Grove Ave. | Buildout for the Visitors' Center at the forthcoming National Pullman Monument Park. | \$ | 250,000.00 | Small Round II B | PRE-DEVELOPMENT | |
| 9 | Balloons Flowers & Gift Baskets | 11033 S Michigan Ave | Applicant wants to do a gut rehab on their balloon and gflower retail shop. Work items include windows, electric, carpentry, bathrooms, HVAC, and others. | \$ | 126,633.00 | Small Round II A | TERMINATED | |
| 10 | Claretian Associates Inc | 3039 E. 91st St. | Buildout of a new fitness center as part of the forthcoming Salud Center, a redevelopment of a vacated large YMCA building on the Southeast side. | \$ | 250,000.00 | Small Round III | PRE-DEVELOPMENT | |
| 10 | Style and Flow Salon | 9912 S. Ewing Ave. | Buildout for a start-up beauty salon specializing in blow outs. | \$ | 12,407.00 | Small Round III | PRE-DEVELOPMENT | |
| 10 | SkyART, NFP., SkyART | 3026 E 91st St | Buildout of a new studio space to expand services of growing arts center. | \$ | 67,000.00 | Small Round II B | WITHDREW | Withdrew due to Board decision regarding longterm plans |
| 12 | Catedral Café | 2455 - 59 S. Christian Ave. | Buildout for start-up vegan restaurant with demo kitchen and rooftop patio. The owners own La Catedral Café & restaurant across the street, an anchor in the Little Village community. | \$ | 204,500.00 | Small Round III | PRE-DEVELOPMENT | |
| 12 | Latinos Progresando | 2724 W Cermak Rd | They will acquire the building from the City and develop it into a hub for cultural activities and events. They will display local art, host discussions and speaking events like MEX talks, have music and theater and other ongoing cultural activities. Will offer high quality legal assistance for immigration services and be open on Saturdays. Project will greatly beautify the Cermak Corridor by renvoating this vacant former public library building. | \$ | 250,000.00 | Small Round II A | PRE-DEVELOPMENT | |
| 12 | Midtown LLC Series 3125 C dba Mason Realty and Associates | 3125 W. Cermak Rd. | Landlord buildout for new restaurant tenant – Cerveza Fiesta Restaurant and Brewpub. In addition to brewpub food and beer offerings, they will conduct brewing classes on site. | \$ | 142,350.00 | Small Round III | PRE-DEVELOPMENT | |
| 12 | Pena's Shoes, Inc. DBA Linda's Sport Shoes | 3236 W 26th St | Renovations and updates to a sporting goods store specializing in athletic footwear. | \$ | 16,500.00 | | PRE-DEVELOPMENT | |
| 12 | La Cremeria Santa Maria | 3300 W 26th St | La Cremeria has been in the community sice 2003 and earned a strong reputation in the community. They want to double their size in 2018 and take over the space that will be vacated by their current tenant at project location. With this move-in they will beautify the facade, windows, doors and lighting for the property. They will be able to increase product offerings with this move. | \$ | 58,500.00 | | PRE-DEVELOPMENT | |

| 12 | Ok Corral, Inc. dba Ok Corral | 3225 W. 26th St. | Buildout for the relocation of a longstanding western wear retailer. They have been in business in Little Village for over 15 years. | \$ 179,400.00 | Small Dound III | PRE-DEVELOPMENT | |
|------|--------------------------------------------------------|-----------------------|------------------------------------------------------------------------------------------------------------------------------------------------------------------------------------------------------------------------------------------------------------------------------------------------------------------------------------------------------------------------------------------------------------------------|--------------------|------------------|-----------------------|---------------------------------------------------------|
| 12 | La Copa, Inc. dba La Copacabana Fruit Market | 2732 W Cermak Rd | Renovations and updates to full service grocery store and neighborhood market. | \$ 170,950.00 | | | Terminated due to unresponsiveness and missed deadlines |
| 14 | Carniceria la Hacienda No. 4, Inc. | 5159 S. Kedzie Ave. | Rehab for grocery store for 4th location of existing grocery business (primary sales of groceries, meat, and produce) | \$ 110,500.00 | Small Round I | COMPLETED | |
| 14 | Emanuel's Chapel Funeral Home | 5112 S Western Ave | Scheduled a closing date for the property in December 2017. Expand renovations beyond what was secured via debt financing. Project is focused on beautifying exterior, while loan is focused on operational needs. This will occur once the building is acquired. | \$ 147,550.00 | Small Round II A | UNDER CONSTRUCTION | |
| 15 | Bridgewater Studio | 4834 S. Oakley Ave | Office / Art Incubator | \$ 1,850,000.00 | Large Round II | PRE-DEVELOPMENT | |
| 15 | Altogether Lovely, Inc. | 1841 W 63rd St | Applicant wants to complete necessary repairs so that they can expand their education center and gain the ability to do more outreach. They also want to expand their salon. In general, this project seeks to expand all of their services and allow them to do more engagement activities with customers, licensed professionals, and youth. Interior and exterior were listed by the applicant as priority repairs. | \$ 24,225.50 | Small Round II A | | Withdrawal due to zoning issue |
| 1 17 | Dog-E-Stylez Grooming Salon, LLC | 1944 W 47th St | Renovations to pet store and grooming salon and development of adjacent dog park. | \$ 55,900.00 | Small Round II B | | Terminated due to unresponsiveness and missed deadlines |
| 1 16 | Garifuna Flava Caribbean Restaurant | 2516 - 18 W. 63rd St. | Expand kitchen and reconfigure interior to accommodate demand for restaurant as well as catering business, update façade, ADA compliance, parking lot, fencing, and a new security system | \$ 212,500.00 | | PRE-DEVELOPMENT | |
| I IN | Inner-City Muslim Action Network (IMAN) | 1207-11 W 63rd St | In process of purchasing the building. Will own by Spring 2018. Part of The Healthy Marketplace at 63rd and Racine initiative. Purchase and renovate a vacant building to turn it into the ideal corner store for IMAN's 42 partner corner stores. It is to be connected to the broader 63rd Street Corridor project. | \$ 250,000.00 | | PRE-DEVELOPMENT | |
| 16 | Taqueria Maravatio Inc | 2625 W. 59th St. | Buildout for relocation and expansion of existing Mexican restaurant. | \$ 186,387.50 | Small Round III | PRE-DEVELOPMENT | |
| 16 | Verity Investments, LLC - Series | 6239 S Ashland Ave | Buildout for new tenant: "Haute Brats," a social enterprise that will serving takeout American classics and provide workforce development training in conjunction with local organizations. | \$ 149,828.25 | | PRE-DEVELOPMENT | |
| 16 | Englewood Branded Inc | 1546 W. 63rd St. | Renovations to existing neighborhood-centric screen printing shop. The renovations will allow them to improve the retail area and the screen printing training area. | \$ 162,500.00 | | PRE-DEVELOPMENT | |
| 16 | Teatro Tariakuri (Dance Theater & Performance Arts) | 3117 W. 63rd St. | Exterior renovations (façade, storefront and roofing) to an existing dance theatre company that provides services to children and adults. They offer classes in English and Spanish. | \$ 35,750.00 | | NDER CONSTRUCTIO | N |
| | Development Corp. | 7861 S. Halsted St. | Renovations to six (6) unit commercial property to fill three (3) vacant units and to update the façade. | \$ 50,000.00 | Small Round III | PRE-DEVELOPMENT | |
| 17 | <u> </u> | 7721 S. Ashland Ave | Commercial Kitchen / Urban Farming | \$ 1,000,000.00 | Large Round II | PRE-DEVELOPMENT | |
| 1 17 | RH Sneed's Hardware & Maintenance LLC | 1650 W. 79th St. | Interior and exterior renovations for a longstanding, minority-owned, independent hardware store. | \$ 23,075.00 | Small Round III | PRE-DEVELOPMENT | |

| | _ | _ | _ | 1 | | ı | |
|----|------------------------------------------------------------------------------|----------------------------------|---------------------------------------------------------------------------------------------------------------------------------------------------------------------------------------------------------------------------------------------------------------------------------------------------------------------------------------------------------------------------------------------|----|--------------|------------------|-----------------|
| 17 | BJ's on 79th Inc., dba BJ's Market & Bakery | 1156 W 79th St | Renovations and updates to a longstanding neighborhood eatery. | \$ | 77,805.00 | | PRE-DEVELOPMENT |
| 17 | The Build Brothers | 2612 W. 71st St. | Buildout for a new office space for engineering and construction company including a technical training center. They will offer training to 14-21 year olds for technical programs such as AutoCad and Micro-Station. | \$ | 250,000.00 | | PRE-DEVELOPMENT |
| 18 | Coalition for the Remembrance of Elijah Muhammad Inc. | 2433 W. 71st St. | Renovations of existing TV broadcast studio to add radio and web-based services. C.O.R.E.'s programming is intended to help with outreach center serving local residents and the surrounding community. | \$ | 138,831.50 | | PRE-DEVELOPMENT |
| 18 | AGB Investigative Services, Inc. | 2445 W. 71st St. | Redvelopment of property to accommodate professional office for a full service security firm. | \$ | 83,074.50 | Small Round III | PRE-DEVELOPMENT |
| 18 | The Honeycomb | 2547 W. 71st St. | Renovate property to re-open neighborhood sportsbar that was shut down to a fire in 2012 | \$ | 32,500.00 | Small Round I | PRE-DEVELOPMENT |
| 20 | Dust Em Clean Maintenance | 634 E 61st St | Redevelopment of multi-unit commercial building owned and occupied by an existing janitorial and site maintenance company along with new retail tenants. | \$ | 250,000.00 | Small Round II B | PRE-DEVELOPMENT |
| 20 | Definition Theater Company | 6551 S Cottage Grove Ave | Theater | \$ | 1,600,000.00 | Large Round II | PRE-DEVELOPMENT |
| 20 | Laine's Bake Shop, LLC dba Laine's Bake Shop | 6437 - 39 S Cottage Grove Ave | This new location will replace existing facility and serve all of the business's needs: retail/café, office, demo/class area, and production facility. This will increase the bakery's capacity and provide a new commissary that will provide product to new Pullman retail location. Hiring practices designed to hire local employees that have previously struggled to find employment. | \$ | 225,413.50 | | PRE-DEVELOPMENT |
| 20 | POAH Woodlawn Station Master Tenant, LLC | 804 - 820 E. 63rd St. | This project will help POAH increase their budget for tenant improvements for the following new tenants: Brown Sugar Bakery, UPS and Blue Lotus Yoga. The tenants will have less buildout required of them byway of this assistance. | \$ | 125,000.00 | | PRE-DEVELOPMENT |
| 20 | St. Edmund's Redevelopment Corporation | 201-07 E 61st St | New construction of an office building for an established CDC that serves the Washington Park and Woodlawn communities. | \$ | 250,000.00 | | PRE-DEVELOPMENT |
| 20 | Sunshine Gospel Ministries | 360-76 E. 61st St. | Office Space / Business Incubator | \$ | 1,875,000.00 | Large Round I | PRE-DEVELOPMENT |
| 20 | SYTE Corporation | 6793 S. South Chicago Ave. | Office | \$ | 2,108,928.00 | Large Round I | PRE-DEVELOPMENT |
| 20 | Third Baptist Church of Chicago / Heritage Community Development Corporation | 1509 W. 47th St. | Acquisition and buildout for a start-up family-oriented diner offer an "American breakfast." They will collaborate with nearby culinary schools to offer workforce training opportunities. | \$ | 250,000.00 | | PRE-DEVELOPMENT |
| 20 | Wagging Swag Pet Salon | 820 E. 63rd St. | Buildout of a commercial unit in Woodlawn Station for an upscale dog, cat, and general pet grooming salon. Will provide dog walking and doggy daycare services as well. | \$ | 114,238.80 | | PRE-DEVELOPMENT |
| 20 | YWCA Metropolitan Chicago | 6600 S. Cottage Grove. | Expansion for a long standing social services center who is adding a small business incubator and technology training center. | \$ | 131,971.80 | Small Round III | PRE-DEVELOPMENT |
| 20 | Shakespear Rose Culinary Kitchen, LLC | 6246 S. St Lawrence Ave. | Rehab of a commercial space to accommodate a commercial kitchen to incubate food-based businesses. Will offer cooking classes, host events and pop-up restaurants. | \$ | 89,700.00 | | PRE-DEVELOPMENT |

| 20 | M Lounge | 69 East Garfield Blvd. | Buildout/creation of an upscale boutique restaurant called Cleo's and a private event space called M7. M Lounge owns and operates two similar lounges in the South Loop. | \$ 235,300.00 | Small Round III | UNDER CONSTRUCTION | |
|------|------------------------------------------------------------------------------------------------------------------------|--------------------------|-------------------------------------------------------------------------------------------------------------------------------------------------------------------------------------------------------------------------------------------------|------------------|------------------|-----------------------|---------------------------------------------------|
| 20 | Ain't She Sweet Café, LLC | 6253 S Cottage Grove Ave | Open the Chicago-born café's 3rd location in the Woodlawn Station development project. Will provide an alternative to fast food/fried food options in Woodlawn with wifi available to diners and catering and venue rental services. | \$ 69,550.00 | Small Round II A | | Withdrew due to gun violence at proposed location |
| 1 71 | 87 Ashland, LLC dba Beverly Food Market | 8636 S. Ashland Ave. | Building renovations for a start-up grocery store that includes a deli and take- out foods space. The food market occupies a former Walgreens location. | \$ 250,000.00 | | PRE-DEVELOPMENT | |
| 21 | MZZ.Tish's Personal Touch Salon | 8602 S. Racine Ave. | Renovations to an existing beauty salon. | \$ 18,248.75 | Small Round III | PRE-DEVELOPMENT | |
| 21 | Nortom Public Accounting & Auditing Company | 1514 W. 87th St. | Buildout for a start-up accounting services and insurance brokerage firm. | \$ 21,710.00 | Small Round III | PRE-DEVELOPMENT | |
| 21 | The Endeleo Institute, Inc. | 325 W. 95th St. | Acquire, renovate, and transform the vacant property into a sit-down retail coffee shop, Café Du Bois. The project will be developed and managed by The Endeleo Institute who will seek a local resident to manage and operate the coffee shop. | \$ 250,000.00 | | PRE-DEVELOPMENT | |
| 21 | Tom's Pancake House, Back of the Yards LLC | 1500 W. 95th St. | Commercial kitchen and banquet hall renovations for an existing community-oriented banquet facility affiliated with Third Baptist Church of Chicago. | \$ 150,000.00 | | PRE-DEVELOPMENT | |
| 21 | Ivory Dental Specialists | 8344 S. Halsted St. | purchase property (RE contract and loan approval provided) and construct second location of dental practice | \$ 200,000.00 | Small Round I | UNDER CONSTRUCTION | |
| 22 | El Pollo Bravo | 4105 W. 26th St. | Purchase and buildout to re-open a chicken restaurant (specializing in flame grilled chicken). This project will allow Pollo Bravo to remain on the same block they were formerly operating on. | \$ 161,525.00 | | PRE-DEVELOPMENT | |
| 22 | Floreria La Orquidea | 2458 S. Millard Ave. | Acquisition and buildout for relocation and expansion of existing floral arrangement business. | \$ 243,750.00 | Small Round III | PRE-DEVELOPMENT | |
| 22 | FoodHero L3C | 3525 W. 26th St. | Buildout for a shared commercial kitchen with culinary and business training programs. Food Hero is an existing organization that offers certified courses in restaurant management, food mfg, food safety, etc. | 162,500.00 | | PRE-DEVELOPMENT | |
| 22 | Gomez Restaurant LLC dba Don Pepe | 3614 W. 26th St. | Expansion of the restaurant to provide opportunities to feature local LatinX-themed artwork. Don Pepe will work with local artists to showcase their work. The project will add new capacity with a new exhaust hood and walkin freezer. | \$ 35,999.60 | | PRE-DEVELOPMENT | |
| 22 | JM & AM Corporation dba Restaurant Y Taqueria La Justicia | 3901 W 26th St | Exterior and interior renovattions to a long-standing family-owned Mexican restaurant. | \$ 76,700.00 | | PRE-DEVELOPMENT | |
| 22 | Little Village 26 Street Area Chamber of Commerce, Inc., dba Little Village Chamber of Commerce (XQuina Cafe) | 3534 W 26th St | Rehab of vacant multi-unit building for a new community café on groundfloor with an office incubator and training space on the top floor operated by the Little Village Chamber of Commerce. | \$ 250,000.00 | | PRE-DEVELOPMENT | |
| 22 | Martinez Funeral Home, Inc. | 2534 S. Pulaski Rd. | Interior and exterior renovations to independently owned, LatinX funeral home. | \$ 114,400.00 | Small Round III | PRE-DEVELOPMENT | |
| 22 | Small Time Inc dba Jacaranda Ba | 3608 W. 26th St. | Beautification of the space for a neighborhood tavern and lounge. Project will include the addition of a back patio, too. | \$ 83,850.00 | Small Round III | PRE-DEVELOPMENT | |

| 22 | Leon Restaurant, Inc. dba Nuevo Leon Restaurant | 3657 W 26th St | As the ownership is transferring from multiple family members to Laura, she is reinvesting and updating the restaurant. She will redevelop their customer parking lot and renovate the façade facing 26th St as well as their sign. | 98,995.00 | Small Round II A | | Terminated due to unresponsiveness and missed deadlines |
|----|----------------------------------------------------------------|-------------------------|--------------------------------------------------------------------------------------------------------------------------------------------------------------------------------------------------------------------------------------------------------------------------------------------------------------------------------------------------------------------------------------------------------------------------------|--------------------|------------------|-----------------------|---------------------------------------------------------|
| 22 | Enlace Chicago | 2759 S. Harding Ave. | Office Space / Business Incubator | \$ 550,000.00 | Large Round I | UNDER CONSTRUCTION | |
| 22 | Moreno's Discount Liquors dba Osito's Tap | 2553 S Ridgeway Ave | Buildout for their taproom concept. Covert 1,000 SF first floor storefront into a tavern. Interior design work with updates to structure and MEP per code and accessibility requirements. | \$ 162,500.00 | Small Round II A | UNDER CONSTRUCTION | |
| 22 | Tropical Optical Company | 3624 W 26th St | Exterior and interior renovations for a full service optical office. | \$ 156,000.00 | Small Round II B | UNDER CONSTRUCTION | |
| 22 | Panaderia Coral, Inc. | 3807 W. 26th St. | Interior renovations to increase capacity for lonstanding neighborhood bakery that has been serving the community since 1980. | \$ 95,230.70 | Small Round III | | Withdrew due to project scope issues. |
| 23 | WM Initiatives, LLC dba WINGS | 3513 W 63rd St | Open up a new resale store focusing on clothing and housewares serving the Southwest Side. The profits from resale stores (this would be the 4th) service 25% of the organization's budget which provides services to victims of domestic violence. The retail space would be developed under WINGS housing/domestic violence facility which they owned and developed in coordination with Greater Southwest Dev Corporation. | 150,000.00 | Small Round II A | PRE-DEVELOPMENT | |
| 24 | Karla's Kitchen of Chicago | 801 S. Pulaski | Buildout for soul food restaurant. | \$ 200,000.00 | Small Round I | PRE-DEVELOPMENT | |
| 24 | Acuario Piscis Inc dba Acquario Piscis Pet Store & Grooming | 3040 W. Cermak Rd. | Interior and exterior renovations (including façade enhancement) for the existing pet store and grooming salon. Locally and family-owned business that sells pet supplies, reptiles, birds, rodents, and fish. | \$ 47,898.50 | | PRE-DEVELOPMENT | |
| 24 | Del-Kar Pharmacy, Inc. | 3726 W 16th St | Del-Kar has been in the community since 1960 and is ready for a face lift to modernize the space. In addition to replacing the roof, it will install new floors, lighting, windows and update restrooms. Del-Kar plans to expand and reconfigure its retail offerings thereafter to include more health/wellness items and more nutritional supplements. Also, new food items as healthy food options are lacking in the area. | \$ 102,375.00 | Small Round II A | PRE-DEVELOPMENT | |
| 24 | Duwell Fish #2 dba Duwell Fish Company | 617 S. Pulaski Rd. | Existing fish retailer renovating their parking lot and building out space for an outdoor farmer's market. A 50-year old family-owned company. | \$ 80,207.69 | Small Round III | PRE-DEVELOPMENT | |
| 24 | Lawndale Christian Development Center | 3804 W. 16th St. | Restaurant buildout in King Legacy Apartment bldg for Turkey Chop who has signed a LOI | \$ 20,250.00 | Small Round I | PRE-DEVELOPMENT | |
| 24 | Street Vendors Association of Chicago dba Vendors Kitchen | 3654 W. 16th St. | Building purchase and commercial kitchen expansion for an existing Mexican street vendor cooperative. | \$ 110,000.00 | | PRE-DEVELOPMENT | |
| 24 | The Boyce Group | 3452-58 W. 16th St. | Buildout for a multi-tenant commercial building that will house staffing agency and start-up barbeque themed sports bar. | \$ 138,450.00 | Small Round III | PRE-DEVELOPMENT | |
| 24 | Ma Dear's Down Home Kitchen | 2136 S. Pulaski Rd. | Expansion of existing small restaurant into larger sit down soul food restaurant (using adjacent space) that can accommodate 70-100 seats | \$ 39,000.00 | | | Withdrew due to lack of follow through |
| 24 | Pretty Dapper, P.C. | 3810 W 16th St | Applicant wants to open a second day spa at the MLK complex, which as received city funding in the past. Work items include HVAC, plumbing, and others. | \$ 32,955.00 | Small Round II A | | Withdrew due to scofflaw issues |
| 24 | Homan Grown | 1554 S. Trumbull Avenue | Construction of perennial nursery that will wholesale perennial plants for local contractors and landscapers. Will train and hire new employees. | \$ 45,737.25 | Small Round I | UNDER CONSTRUCTION | |
| 24 | Leamington Foods | 3250 W. Roosevelt Rd. | Grocer | \$ 1,547,484.71 | Large Round I | UNDER CONSTRUCTION | |
| 24 | North Lawndale Employment Network | 1111 S HOMAN | Mixed-use / Retail / Café | \$ 2,500,000.00 | Large Round II | UNDER CONSTRUCTION | |

| 24 | Cinemas Entertainment, LLC | 3300 W. Roosevelt Rd. | Build out of sit-down dining area and gaming center within movie theater serving the North Lawndale community. | \$ 249,775.00 | Small Round II B | | Withdrew due to business issues |
|----|-----------------------------------------------------------|------------------------|-----------------------------------------------------------------------------------------------------------------------------------------------------------------------------------------------------------------------------------------------------------------------|--------------------|------------------|-----------------------|---------------------------------------------------------|
| 24 | Skyler Dees Catering Company | 3806 W. 16th St. | Buildout of 1,250 SF of commercial space for catering company that will be located in MLK Legacy Apartment complex. | \$ 52,695.50 | | | Withdrew due to personal issues |
| 26 | PMJ Enterprises, Inc. | 4122 W. Grand Ave. | Façade repairs for a general contracting company's professional office. | \$ 145,662.40 | Small Round III | PRE-DEVELOPMENT | |
| 26 | Rincon Family Services | 3942 W. North Ave. | Buildout for a technology training center extension of a family support center. | \$ 237,250.00 | Small Round III | PRE-DEVELOPMENT | |
| 27 | ESPO Group | 2800 W. Madison Street | Acquire and gut rehab property for California Smoke House, replacing Wallace's Catfish Corner. | \$ 150,000.00 | Small Round I | PRE-DEVELOPMENT | |
| 27 | DragonFLY Gallery and Creative Spaces | 2436 W. Madison St. | Acquisition and buildout for an art gallery and studio that will also offer classes and programming for local high school students. | \$ 98,325.00 | Small Round III | PRE-DEVELOPMENT | |
| 27 | Herban Produce | 2858 W. Van Buren St. | Expansion for existing urban farm and buildout of adjacent commercial storefront for an associated events space. | \$ 150,751.25 | Small Round III | PRE-DEVELOPMENT | |
| 27 | JAM Enterprise of Illinois (Etcetera) | 2674 W Madison St | Comprehensive redevelopment for a start-up sports bar that will be multi- level serving the East Garfield Park community. They have architectural drawings to accommodate up to 200 patrons. | \$ 250,000.00 | Small Round II A | PRE-DEVELOPMENT | |
| 27 | West Humboldt Park Family & Community Development Council | 3620 W. Chicago Ave. | Renovations for a nerighorhood CDC focused on business development and commercial corridor enhancements. | \$ 120,282.50 | | PRE-DEVELOPMENT | |
| 27 | 345 Art Gallery LLC | 345 N. Kedzie Ave. | Purchase of two (2) adjacent lots; excavation and clean up, new concrete foundation, building addition, electrical, HVAC, fencing, architectural design work, landscaping for Performing & Visual Arts venue that runs classes, exhibits, and provides meeting space. | \$ 40,000.00 | Small Round I | UNDER CONSTRUCTION | |
| 27 | Madland Industries, LLC | 328 N. Albany Ave | Commercial / Café | \$ 660,000.00 | Large Round II | UNDER CONSTRUCTION | |
| 28 | Head Quarters, Inc. dba Head Quarters Barber Academy | 5131 W Madison St | Want to provide skills training for community members. Project is partially focused on correcting building code violations. | \$ 112,515.00 | Small Round II A | PRE-DEVELOPMENT | |
| 28 | Ogden Commons | 2632-2646 West Ogden | Restaurants / Office Space | \$ 2,500,000.00 | Large Round II | PRE-DEVELOPMENT | |
| 28 | Spirit & Soul Catering | 5141 W. Madison St. | Buildout for a start-up southern style restaurant and catering operation. | \$ 41,925.00 | Small Round III | PRE-DEVELOPMENT | |
| 28 | West Austin Development Center | 4920 W. Madison St. | renovate 1000 SF of 3-story property occupied by childacare facility to be a theater - West Austin Cultural Theater - used for a variety of programming and conduct other renovations for social service/teacher training and child care programming | \$ 125,000.00 | Small Round I | | Terminated due to unresponsiveness and missed deadlines |
| 28 | Wincorp Ventures | 2838 W. Roosevelt Rd. | Conversion of existing convenience store into small grocery with healthier food options. | \$ 159,217.50 | Small Round III | PRE-DEVELOPMENT | |
| 29 | Ted & Jacquie's, Inc. dba Ted's Place | 5813 W Madison St | Renovations and updates to longstanding community tavern. | \$ 20,800.00 | Small Round II B | COMPLETED | |
| 29 | The Kehrein Center for the Arts | 5608 W. Washington | Theater | \$ 1,000,000.00 | Large Round I | COMPLETED | |
| 29 | | 5752-56 W Chicago Ave | Renovations and updates to established and family-owned barbecue restaurant. | \$ 124,408.05 | | PRE-DEVELOPMENT | |
| 29 | Avenue Dogs | 5845 W. Chicago Ave. | Buildout of vacant office space for a new Vienna beef hot dog stand. Applicant will also renovate the adjacent vacant lot to build an outdoor patio for seating during warmer months. | 51,350.00 | Small Round III | PRE-DEVELOPMENT | |
| 29 | Melvina Arts, LLC dba Melvina Masterminds STEAM Center | 6114 W. North Ave. | Buildout for a new community focused STEAM center, led by comedian and Chicago native Hannibal Burress, that will include a venue for performing arts programming. | \$ 250,000.00 | | PRE-DEVELOPMENT | |

| | | | 1 | | | | |
|----|---------------------------------------------------|----------------------------|-------------------------------------------------------------------------------------------------------------------------------------------------------------------------------------------------------------------------------------------------------------------------------|------------------|------------------|-----------------------|---------------------------------------------------|
| 29 | Mosaic Wellness and Beauty Bar | 5658 - 60 W. Madison St. | Buildout for start-up full service salon including wellness services. | \$ 48,750.00 | Small Round III | PRE-DEVELOPMENT | |
| 29 | The Lighthouse Café LLC | 524 S. Laramie Ave. | Buildout for start-up neighborhood coffee shop. | \$ 29,425.50 | Small Round III | PRE-DEVELOPMENT | |
| 29 | Uncle Remus Restaurant, Inc. | 5611 W. Madison St. | Rehabilitation of the commercial portion of the building (interior) to repair sinking floors and improve functionality; façade improvements, new roofing, and fencing. Goal is to make this location resemble the more modern 47 th St location. | \$ 50,000.00 | Small Round I | PRE-DEVELOPMENT | |
| 29 | Chubby's Char House | 5963 W Madison St | Build out for a start-up restaurant that will hire and train ex-offenders. | \$ 130,325.00 | Small Round II B | UNDER CONSTRUCTION | |
| 29 | MacArthurs | 5412 W. Madison Street | Fix the roof of West Side staple MacArthurs. | \$ 40,000.00 | Small Round I | | Withdrew due to business issues |
| 29 | | 5904 W. Madison St. | renovate storefront space and facade for a start-up sweet shop, wants to build out space for people to work and congregate a la neighborhood Starbucks | \$ 94,575.00 | Small Round I | | Withdrew due to medical issues |
| 34 | Primestor 119, LLC., dba Marshfield Plaza | 11700 S Marshfield Ave | Rehabbing space for new tenants. | \$ 213,538.50 | Small Round II A | COMPLETED | |
| 34 | Cynthia's Gumbo Express, Inc. | 10333 S Halsted St | Leasing and renovating a space at Acorn Plaza for their 4-year-old restaurant and catering business. | \$ 68,250.00 | Small Round II A | | Withdrew due to business decision. |
| 34 | Love Dental | 11139 S. Halsted St. | Renovations to a parking lot for a general dental office. | \$ 25,350.00 | Small Round III | PRE-DEVELOPMENT | |
| 34 | Far South CDC | 9951 S. Halsted St. | Renovations to office space to help Far South CDC increase its office capacity, providing space for 18 – 25 employees. | \$ 49,510.00 | Small Round III | PRE-DEVELOPMENT | |
| 34 | Gatling's Chapel, Inc. | 10223-10227 S. Halsted St. | Buildout for a state of the art events center affiliated with nearby Gatling's Chapel to support and grow the 30-year old business. | \$ 250,000.00 | Small Round III | PRE-DEVELOPMENT | |
| 34 | Halsted Memorial Chapels | 12345 S. Halsted St. | Interior and exterior renovations to convert a former bowling alley into a new funeral home offering affordable services to the community. | \$ 250,000.00 | Small Round III | PRE-DEVELOPMENT | |
| 34 | LeKula Café | 645 - 53 W 119th St | Open a start-up Western Europen café themed bar/lounge/restaurant with 2 stories and ample parking. Restaurant will feature blues and jazz music. Majority of sales will come from alcoholic drinks and it will cater to 30+ crowd. | \$ 200,000.00 | Small Round II A | PRE-DEVELOPMENT | |
| 34 | LSE Enterprises, Inc., dba Larry's Barber College | 10456 S Halsted St | Purchase and rehab to longstanding barber shop and college. | \$ 156,000.00 | Small Round II B | PRE-DEVELOPMENT | |
| 34 | Mohan Holdings, Inc. dba Hoagie Kingz | 10314 s halsted st | Tenant buildout for new sandwich shop specializing in hoagies, steak sandwiches, gyros, wings, Italian beefs, etc. The applicant owns and operates a Beggars Pizza in the same retail strip. | \$ 36,985.00 | | PRE-DEVELOPMENT | |
| 34 | Smokey Zo's LLC | 11641 S. Halsted Ave. | Buildout for a start-up wife-and-husband-owned barbecue restaurant. | \$ 53,250.00 | Small Round III | PRE-DEVELOPMENT | |
| 34 | Ambassador Floral | 11045 S. Halsted St. | Purchase and rehab property and add a garden center to an existing floral business. | \$ 200,000.00 | Small Round I | | Withdrew due to family issues and landlord issues |
| 34 | Creators By Nature Arts Center | 149 West 111th Street | Purchase and build out 4200 SF for an art gallery, artist loft, and theater space. | \$ 48,880.00 | | TERMINATED | Withdrew due to site control issues |
| 34 | Damenzo's Pizza | 11226 S. Halsted | roofing, fencing, signage and black top paving for pizza restaurant | \$ 40,000.00 | Small Round I | | Withdrew due to lack of follow through |
| 36 | Garcia's Svcs, Inc. | 5134 W Grand Ave | 5-year lease effective January 1 2018. Expand the business into a larger location with a storefront. Electrical work, plumbing work, excavation, masonry, renovation, higher ceiling, and furnace system. New location will allow applicant to have an in-house legal expert. | \$ 68,250.00 | | PRE-DEVELOPMENT | - |

| 37 | Brown Sugar Bakery | 4800 W. Chicago Avenue | Rehab of commercial space at Chicago/Cicero @ The Austin Wellness Center for expansion of existing bakery. | \$ 110,000.00 | Small Round I | PRE-DEVELOPMENT | |
|----|-----------------------------------------|-------------------------|--------------------------------------------------------------------------------------------------------------------------------------------------------------------------------------------------------------------------|------------------|------------------|-----------------|---------------------------------------------------------------------|
| 37 | Detongress Grayer | 5449 W. Division St. | Buildout for a start-up fresh meat and vegetables store. | \$ 79,300.00 | Small Round III | | Unresponsive - may terminate Seeking help from local partners |
| 37 | Sky-Light Carpentry Services | 5420 W. Division St. | Build out for a new shared office space serving small businesses in the finance, insurance and real estate industries. | \$ 152,327.50 | Small Round II B | PRE-DEVELOPMENT | |
| 37 | Stone Community Development Corporation | 4932-36 W. Chicago Ave. | Renovations of multi-tenant commercial space for professional office space, a community center operated by Stone Community CDC, and a new gourmet popcorn retailer. | \$ 250,000.00 | | PRE-DEVELOPMENT | |
| 37 | TheJumperStore.com Inc | 5315 W. Lake St. | Existing party rental company looking to open a new location within one of the markets where a lot of their existing clientele are. This new location will help them expand their business. | \$ 187,200.00 | Small Round III | | Unresponsive - may terminate Seeking help from local partners |
| 37 | Windy City Mushroom, LLC | 4514 W. North Ave. | Complete renovations including façade and mechanicals for a new mushroom growing facility. Windy City Mushroom will sell to local restaurants and retailers and will also donate extra mushrooms to local food pantries. | \$ 250,000.00 | Small Round III | PRE-DEVELOPMENT | |

NOF - List of Awardees

As of: 11/12/2019

| Ward | Business Name | Address | Project Description | , | Total NOF Grant | Class | Current Status | Reason for Withdrawal |
|------|--------------------------------------------|-----------------------------------------------------------------------|---------------------------------------------------------------------------------------------------------------------------------------------------------------------------------------------------------|----|-----------------|------------------|-----------------------|----------------------------------------------------------------------------------------------|
| 3 | Gallery Guichard, LLC | 446-50 E. 47th St. | Acquire vacant lot and renovate it for new sculpture garden | \$ | 15,000.00 | Small Round I | COMPLETED | |
| 3 | Shawn Michelle's Churned | 56 E. 47th St. | gut rehab/"from the studs" build-out of a storefront for an ice cream parlor | \$ | 62 259 00 | | | |
| 3 | Homemade Ice cream, Inc. | 30 E. 47th St. | and warm pie pantry (Desert Bar) | Þ | 63,358.00 | Small Round I | COMPLETED | |
| | , | 78 E. 47th St. | Complete renovation/build-out of a storefront for coffee shop functionality | \$ | 74,750.00 | Small Round I | COMPLETED | |
| 3 | Bronzeville Culinary Kitchens, | 436 E 47th St | Buildout of new shared commercial kitchen and events facility to support | \$ | 250,000.00 | | | |
| | Inc. | 130 L 17th St | new and existing food-based small businesses. | Ψ | 250,000.00 | Small Round II B | PRE-DEVELOPMENT | |
| 3 | GN Bank | 4619 S. King Drive | Renovations for a the only remaining black-owned, community bank in Chicago, the successor to ISF. | \$ | 50,850.00 | Small Round III | PRE-DEVELOPMENT | |
| 3 | Julian and Jonathan Mickelson | 363 - 365 E 51st St | Redevelopment of vacant ground floor commercial units to provide move-in ready restaurant space to restauranteurs. | \$ | 250,000.00 | Small Round II B | PRE-DEVELOPMENT | |
| 3 | Peach's on 47th, Inc. | 4652 S King Dr. | Restaurant | \$ | 400,000.00 | Large Round II | PRE-DEVELOPMENT | |
| 3 | South Side Community Art Cente | 3831 S Michigan Ave | Comprehensive building restoration for City landmark building that is home to a longstanding arts and culture organization. | \$ | 250,000.00 | Small Round II B | PRE-DEVELOPMENT | |
| 3 | | 335 E. 51st St. | Buildout for minority/woman-owned start-up vegan café with a library theme. They will create a "lending library" wall of books for customers. | \$ | 54,600.00 | Small Round III | PRE-DEVELOPMENT | |
| | Bolat African Cuisine dba Iyanze Bronze | 308 E. 51st St. | Restaurant buildouit for 2nd location for Nigerian cafeteria style restaurant in Bronzeville Cookin' building. | \$ | 101,124.00 | Small Round I | UNDER CONSTRUCTION | |
| 3 | Bronzeville Salon Suites, LLC | 80 E. Pershing Rd. | Office space / Beauty Professionals Incubator | \$ | 720,334.00 | Large Round I | UNDER CONSTRUCTION | |
| 3 | 13th Flow, LLC | 30 W. Garfield Blvd. | Renovations to an existing fitness facility serving the Washington park community. | \$ | 45,500.00 | Small Round III | | Withdrew due to site control issues |
| 3 | 57th Street Bookcase LLC | 4130 S. Wabash Ave. | Buildout of new HQ for a direct-to-consumer furniture maker with a contemporary-modern aesthetic. The building will be used for production space, gallery space and event space. | \$ | 250,000.00 | Small Round III | | Withdrew due to business decision to focus on the relocation of their manufacturing facility |
| 3 | Metropolitan Premier Grocery | 56 E. 47th St. | Buildout of new grocery store to service Rosenwald tenants and local community. | \$ | 110,500.00 | Small Round II B | | Withdrew due to business issues |
| 4 | | 1000 E. 43rd St.; 926 - 28 E. 43rd St.; 1001 - 1005 E. 43rd St. | Façade improvements to multi-unit commercial property and development of new parking serving local businesses. | \$ | 228,800.00 | Small Round II B | PRE-DEVELOPMENT | |
| 4 | The Grove on Cottage | 4528 S Cottage Grove Ave | Office Space / Mixed-Use | \$ | 1,500,000.00 | Large Round II | PRE-DEVELOPMENT | |
| 4 | Nut'n'Egg Bakery and Catering, LLC | 900 E. 47th Street | Restaurant buildout for former home-based bakery (22 years in business), creation of brick and mortar café that serves breakfast and lunch fare with local hiring goals. | \$ | 110,648.85 | Small Round I | | Withdrew due to site control issues |
| 4 | Little Black Pearl Workshop, Inc. | 1060 E 47th St | Applicant wants to do an interior buildout of her building to accommodate a non-profit restaurant. Work items include ventilation, plumbing, and others. | \$ | 76,050.00 | Small Round II A | UNDER CONSTRUCTION | |
| 5 | Annie B. Jones Community Services Inc. | 1818 E. 71st St. | Building renovations for arts and culture organization including the buildout of a 125-seat black box theatre. | \$ | 118,950.00 | Small Round III | PRE-DEVELOPMENT | |
| 5 | 7 ONE STREET | 2311 - 13 E. 71st St. | Buildout for casual dining restaurant and bar that pays homage to neighborhood history. They will serve comfort food with a modern twist and name menu items after prominent neighborhood Street names. | \$ | 50,000.00 | Small Round III | UNDER CONSTRUCTION | - |

| 5 | Give Me Some Sugah | 2234 E. 71st St. | Renovations to existing local bakery to increase commercial kitchen | \$ 12 | 2,805.00 | Small Round III | PRE-DEVELOPMENT |
|---|--------------------------------------------------------------|--------------------------------------------------------|----------------------------------------------------------------------------------------------------------------------------------------------------------------------------------------------------------------------------------|--------|----------|------------------|----------------------------------|
| 5 | Harvest18, LLC | 2100 E. 71st St. | Buildout for new food hall, incubator and business accelerator. | \$ 110 | 0,000.00 | | PRE-DEVELOPMENT PRE-DEVELOPMENT |
| 5 | Healthfinity & Beyond, LLC., dba M&R Prescription Center | 1959 E 71st St | Improve store visibility, improve security and modernize the exterior and internal storefront. New illuminated store sign, new black store front, new security system, new flooring, finish, and new half walls at display area. | \$ 1: | 5,000.00 | | PRE-DEVELOPMENT |
| 5 | Jeffery Java and Old Fashioned Donuts | 1951 E 71st St | Buildout of start-up coffee shop and café featuring local favorit Old Fashioned Donuts. | \$ 250 | 0,000.00 | Small Round II B | PRE-DEVELOPMENT |
| 5 | The Foodies Spot (formerly Rock the Islands Café) | 7114 S. Yates Blvd. | Buildout for a start-up restaurant that will feature fare inspired by Jamaican, Haitian, and Cuban cuisines. | \$ 59 | 9,475.00 | Small Round III | PRE-DEVELOPMENT |
| 5 | | 6948 S. Stony Island Ave. | Building renovations for a start-up paint and decorating products retailer. | \$ 90 | 0,870.00 | Small Round III | PRE-DEVELOPMENT |
| 5 | Full Video Production Services, Inc. | 2226 E. 71st St. | Acquisition of an adjacent lot and renovations to an existing video production service business. | \$ 250 | 0,000.00 | Small Round III | PRE-DEVELOPMENT |
| 5 | Urban Core, Inc. | 1840 E. 71st St. | Buildout to accommodate four new health-focused businesses including yoga studio. | \$ 23: | 5,599.00 | Small Round III | PRE-DEVELOPMENT |
| 6 | A2 Express, Inc. | 6901 - 09 S. Wentworth Ave. / 141 - 147 W. 69th St. | Buildout and renovations for multi-tenant commercial property. | \$ 250 | 0,000.00 | Small Round III | PRE-DEVELOPMENT |
| 6 | Calahan Funeral Home | 7046 S Halsted St | Expansion of an existing funeral home with a building addition and new parking. | \$ 250 | 0,000.00 | Small Round II B | PRE-DEVELOPMENT |
| 6 | Chicago Army & Lou's | 416-24 E 75th St | Applicant wants to renovate the building to include patio dining, wifi, second floor additions including a cigar lounge and rooftop diing, and other modifications. They will host live music and specials. | \$ 150 | 0,000.00 | Small Round II A | PRE-DEVELOPMENT |
| 6 | Constance Simms Kincaid dba 5 Loaves too Eatery | 405 E. 75th St. | Rehab and expansion of established neighborhood restaurant that will allow them to grow into adjacent storefront, increase capacity and improve efficiency. | \$ 21 | 1,602.30 | Small Round III | PRE-DEVELOPMENT |
| 6 | EEM, Inc. dba Cultural Refresh Internet Café | 352 E 71st St | Buildout for new restaurant Doughboy's specializing in soul food and other specialty items. | \$ 6 | 1,750.00 | Small Round II B | PRE-DEVELOPMENT |
| 6 | Frances Wilson Mitchell, Inc. dba Frances Cocktail Lounge | 307 E. 75th St. | Expansion of longstanding neighborhood tavern with an all seasons back patio and expansion of kitchen. | \$ 5. | 5,267.65 | Small Round III | PRE-DEVELOPMENT |
| 6 | Jas Family Support Services / Stewart Music Emporium | 212 E. 79th St. | Buildout for start-up music store that offers rentals, music lessons and rehearsal space. | \$ 162 | 2,678.63 | Small Round III | PRE-DEVELOPMENT |
| 6 | Kusanya Café Inc | 823 W. 69th St. | Renovations to neighborhood café and adjacent space to allow for an expansion where they will offer wellness and yoga classes. | \$ 5: | 5,250.00 | Small Round III | PRE-DEVELOPMENT |
| 6 | Nubian Nation Inc dba Nubian Nation Greek Boutique | 7525 S. Vincennes Ave. | Beautification of an existing retailer/distributor (e-commerce business) of merchandise for black Greek letter organizations. They have been in business at this location for 18 years. | \$ 90 | 0,735.00 | Small Round III | PRE-DEVELOPMENT |
| 6 | Party Wheelz, LLC dba Party Wheelz | | Acquisition and buildout for start-up event space focused on birthdays for ages 3 - 12. Kids will be able to drive high-end brand electric cars that can be remotely controlled by parents. | \$ 13. | 2,184.00 | Small Round III | PRE-DEVELOPMENT |
| 6 | The Woodshop Art Gallery | 441 E. 75th St. | Renovations to update longstanding community anchor art gallery, custom cabinetry maker and frame shop. The Woodhsop has been serving the South Side for over 40 years. | \$ 4. | 5,175.00 | | PRE-DEVELOPMENT |
| 6 | Tracie Starling | 407 E 75th St | Focusing on improvements to the façade, the owner seeks to make the building more aesthetically pleasing. Work items include tuck-pointing, HVAC, and others. | \$ 159 | 9,000.00 | Small Round II A | PRE-DEVELOPMENT |

| | 1 | T | T | 1 | | | T | |
|---|---------------------------------------------------------------------------------------------------|---------------------------|-------------------------------------------------------------------------------------------------------------------------------------------------------------------------------------------------------------|----|--------------|------------------|-----------------------|-------------------------------------|
| 6 | Original Soul Vegetarian | 203 E 75th St. | Purchase and rehabilitate 3-unit contiguous existing restaurant to modernize it. Looking to purchase from landlord and do a complete rehab. | \$ | 200,000.00 | Small Round I | UNDER CONSTRUCTION | |
| 6 | Marlon Alford dba Marlon's Chicken, Inc. | 602 E 75th St | Building upgrades to a neighborhood eatery specializing in chicken. | \$ | 37,250.00 | Small Round II B | WITHDREW | Withdrew due to business issues |
| 7 | South Shore Brew | 1745 E. 71st Street | Buildout coffee shop that service breakfast and brunch fare with fresh smoothies and other high quality drinks. | \$ | 58,955.00 | Small Round I | COMPLETED | |
| 7 | Majani Food Emporium, dba Majani | 7355 S. Exchange Ave. | Buildout of a commissary kitchen and corporate offices for a growing vegan restaurant and catering company. | \$ | 159,250.00 | Small Round II B | PRE-DEVELOPMENT | |
| 7 | Sisters in Cinema | 2310 E 75th St. | Purchase and rehab property for new home of film making studio focused on African American history; will provide educational programming. | \$ | 98,500.00 | Small Round I | PRE-DEVELOPMENT | |
| 7 | Unearthed, LLC dba The Quarry Event Center | 2423 E. 75th St. | Renovations (plumbing, walls/roofing, windows, flooring, painting) to existing events center/food hub facility for USDA certified food hub that incubates mico foodbusinesses in shared commercial kitchen. | \$ | 30,000.00 | Small Round I | PRE-DEVELOPMENT | Project Issues |
| 7 | Professional Traditions, LLC dba The New Look Restaurant | 2546 E. 83rd Street | Rehab of existing sit-down restaurant that hires local with new façade, skylights, electrical updates, and new back patio for outdoor seating. | \$ | 40,000.00 | Small Round I | TERMINATED | Withdrawal due to scofflaw issues |
| 7 | Chef Sara's Café | 7201 S. Exchange Ave. | Renovations to existing local café to increase efficiency and improve customer dining area. | \$ | 53,300.00 | Small Round III | WITHDREW | Withdrew due to business decision. |
| 7 | Digital Factory Technologies | 7400 S. Stony Island Ave. | Leasehold improvements including façade and Cat 6e wiring for marketing- tech company that develops geo-location technology (mobile app); committed to local hiring and workforce development work. | \$ | 150,000.00 | Small Round I | WITHDREW | Withdrew due to site control issues |
| 7 | South Shore Chamber of Commer | 1735 E. 71st St. | Buildout for South Shore Chamber of commerce led arts-focused retail incubator to support local artisans. | \$ | 39,563.55 | Small Round III | WITHDREW | Withdrew due to site control issues |
| 8 | Essential Elements - Chicago, Ltd. | 1640 E 87th St | Applicant is a recent SBIF awardee. They have new façade and HVAC. Complete replacement of roof. Replace flooring of sales floor. | \$ | 22,500.00 | Small Round II A | COMPLETED | |
| 8 | Mikkey's Retro Grill | 8126 S. Stony Island Ave. | Rehab building and lot to convert the formerly retail space into 2nd location of Mikkey's Retro Grill (Hyde Park). | \$ | 81,250.00 | Small Round I | COMPLETED | |
| 8 | American Antwan Corporation (Huddle House) | 9401 S. Stony Island Ave. | Restaurant | \$ | 1,100,000.00 | Large Round II | PRE-DEVELOPMENT | |
| 8 | Civic Commons - St. Laurence | 1341-53 E. 72nd Street | Arts / Business Incubator | \$ | 1,600,000.00 | Large Round II | PRE-DEVELOPMENT | |
| 8 | Education & Entertainment, Inc. dba Nipsey's Restaurant & Bar | 9156 S. Stony Island Ave. | Buildout for a start-up southern-style restaurant with 90s theme. | \$ | 95,875.00 | Small Round III | PRE-DEVELOPMENT | |
| 8 | Faye, LLC | 1200 E. 79th St. | Buildout of The Woodlawn, a start-up café and restaurant pop up space and an adjacent office incubator space used for community oriented educational classes. | \$ | 65,000.00 | Small Round II B | PRE-DEVELOPMENT | |
| 8 | Karry Young Development | 1310 E. 75th St. | Buildout for new events venue/banquet hall and a cigar lounge. The project includes a rooftop patio. | \$ | 250,000.00 | Small Round III | PRE-DEVELOPMENT | |
| 8 | M & M Realty LLC | 1701 E. 75th St. | Complete redevelopment of a vacant former carwash for a multi-tenant retail strip to accommodate a new coffee shop and other commercial uses. | \$ | 250,000.00 | Small Round III | PRE-DEVELOPMENT | |
| 8 | The Law Office of Theodore London | 1718 E 87th St | Expansion of existing law practice into an adjacent storefront to support growing business. | \$ | 221,000.00 | Small Round II B | PRE-DEVELOPMENT | |
| 8 | Trinity 95th & Cottage Grove Planned Community Development Series, LLC dba IMANI VILLAGE | 901 E. 95th St. | Buildout of commercial tenant spaces within Imani Village project for a pharmacy, produce market and coffee shop all tenants will have a health focus. | \$ | 219,000.46 | Small Round III | PRE-DEVELOPMENT | |
| 8 | Turner and Tubman, Inc. dba Heritage Café | 8120 S Stony Island | Acquisition and renovations to new (8-months old) neighborhood café owned and operated by a husband and wife. | \$ | 193,450.00 | Small Round III | PRE-DEVELOPMENT | |

| | T | 1 | T | 1 | | T | T | 1 |
|----|--------------------------------------------------------------|--------------------------------|--------------------------------------------------------------------------------------------------------------------------------------------------------------------------------------------------------------------------------------------------------------------------------------------------------------------------------------------------------------------------------------------------------------------------------------------------------------------|----|--------------|------------------|-----------------------|---------------------------------------------------------|
| 8 | Waldron Property Solutions LLC | 9017 S. Cottage Grove | Acquisition and buildout of office space for a general contracting firm. | \$ | 242,450.00 | Small Round III | PRE-DEVELOPMENT | |
| 8 | Mana Gourmet Foods | 942-44 E 79th St | Build out for a start-up café and desert shop that serves an innovative and locally made product. | \$ | 162,500.00 | Small Round II B | PRE-DEVELOPMENT | |
| 8 | Majestic Florist | 8145 S. Cottage Grove | Exterior and interior rehab/overhaul of existing floral shop to make the building more attractive to local residents. | \$ | 150,000.00 | Small Round I | TERMINATED | Withdrawal due to financing issues |
| 8 | Kenwood Dental Group | 1335 E. 87th Street | Renovations and modernization of an existing dental practice. | \$ | 123,863.00 | Small Round II B | UNDER CONSTRUCTION | |
| 8 | Strawberry Café | 1652 E 79th St | Start-up a new restaurant specializing in breakfast that will have great customer servie and cater to the community inleuding hosting events such as business meetings, birthday parties and senior citizen gatherings. Expect to do btw \$100 - \$120K on a monthly basis. | \$ | 250,000.00 | Small Round II A | UNDER CONSTRUCTION | |
| 9 | A.P. Inc. dba AP Deli | 10756-58 S Michigan Ave | Façade and storefront improvements to original location of AP Deli and buildout for a barbershop in an adjacent tenant space. | \$ | 119,600.00 | Small Round II B | PRE-DEVELOPMENT | |
| 9 | Cup O' Joe Coffee LLC - Veteran Roasters | 626 East 111th Street | Retail / Tap Room | \$ | 2,000,000.00 | Large Round II | PRE-DEVELOPMENT | |
| 9 | National Park Foundation | 11057 S. Cottage Grove Ave. | Buildout for the Visitors' Center at the forthcoming National Pullman Monument Park. | \$ | 250,000.00 | Small Round II B | PRE-DEVELOPMENT | |
| 9 | Balloons Flowers & Gift Baskets | 11033 S Michigan Ave | Applicant wants to do a gut rehab on their balloon and gflower retail shop. Work items include windows, electric, carpentry, bathrooms, HVAC, and others. | \$ | 126,633.00 | Small Round II A | TERMINATED | |
| 10 | Claretian Associates Inc | 3039 E. 91st St. | Buildout of a new fitness center as part of the forthcoming Salud Center, a redevelopment of a vacated large YMCA building on the Southeast side. | \$ | 250,000.00 | Small Round III | PRE-DEVELOPMENT | |
| 10 | Style and Flow Salon | 9912 S. Ewing Ave. | Buildout for a start-up beauty salon specializing in blow outs. | \$ | 12,407.00 | Small Round III | PRE-DEVELOPMENT | |
| 10 | SkyART, NFP., SkyART | 3026 E 91st St | Buildout of a new studio space to expand services of growing arts center. | \$ | 67,000.00 | Small Round II B | WITHDREW | Withdrew due to Board decision regarding longterm plans |
| 12 | Catedral Café | 2455 - 59 S. Christian Ave. | Buildout for start-up vegan restaurant with demo kitchen and rooftop patio. The owners own La Catedral Café & restaurant across the street, an anchor in the Little Village community. | \$ | 204,500.00 | Small Round III | PRE-DEVELOPMENT | |
| 12 | Latinos Progresando | 2724 W Cermak Rd | They will acquire the building from the City and develop it into a hub for cultural activities and events. They will display local art, host discussions and speaking events like MEX talks, have music and theater and other ongoing cultural activities. Will offer high quality legal assistance for immigration services and be open on Saturdays. Project will greatly beautify the Cermak Corridor by renvoating this vacant former public library building. | \$ | 250,000.00 | Small Round II A | PRE-DEVELOPMENT | |
| 12 | Midtown LLC Series 3125 C dba Mason Realty and Associates | 3125 W. Cermak Rd. | Landlord buildout for new restaurant tenant – Cerveza Fiesta Restaurant and Brewpub. In addition to brewpub food and beer offerings, they will conduct brewing classes on site. | \$ | 142,350.00 | Small Round III | PRE-DEVELOPMENT | |
| 12 | Pena's Shoes, Inc. DBA Linda's Sport Shoes | 3236 W 26th St | Renovations and updates to a sporting goods store specializing in athletic footwear. | \$ | 16,500.00 | | PRE-DEVELOPMENT | |
| 12 | La Cremeria Santa Maria | 3300 W 26th St | La Cremeria has been in the community sice 2003 and earned a strong reputation in the community. They want to double their size in 2018 and take over the space that will be vacated by their current tenant at project location. With this move-in they will beautify the facade, windows, doors and lighting for the property. They will be able to increase product offerings with this move. | \$ | 58,500.00 | | PRE-DEVELOPMENT | |

| 12 | Ok Corral, Inc. dba Ok Corral | 3225 W. 26th St. | Buildout for the relocation of a longstanding western wear retailer. They have been in business in Little Village for over 15 years. | \$ 179,400.00 | Small Dound III | PRE-DEVELOPMENT | |
|------|--------------------------------------------------------|-----------------------|------------------------------------------------------------------------------------------------------------------------------------------------------------------------------------------------------------------------------------------------------------------------------------------------------------------------------------------------------------------------------------------------------------------------|--------------------|------------------|-----------------------|---------------------------------------------------------|
| 12 | La Copa, Inc. dba La Copacabana Fruit Market | 2732 W Cermak Rd | Renovations and updates to full service grocery store and neighborhood market. | \$ 170,950.00 | | | Terminated due to unresponsiveness and missed deadlines |
| 14 | Carniceria la Hacienda No. 4, Inc. | 5159 S. Kedzie Ave. | Rehab for grocery store for 4th location of existing grocery business (primary sales of groceries, meat, and produce) | \$ 110,500.00 | Small Round I | COMPLETED | |
| 14 | Emanuel's Chapel Funeral Home | 5112 S Western Ave | Scheduled a closing date for the property in December 2017. Expand renovations beyond what was secured via debt financing. Project is focused on beautifying exterior, while loan is focused on operational needs. This will occur once the building is acquired. | \$ 147,550.00 | Small Round II A | UNDER CONSTRUCTION | |
| 15 | Bridgewater Studio | 4834 S. Oakley Ave | Office / Art Incubator | \$ 1,850,000.00 | Large Round II | PRE-DEVELOPMENT | |
| 15 | Altogether Lovely, Inc. | 1841 W 63rd St | Applicant wants to complete necessary repairs so that they can expand their education center and gain the ability to do more outreach. They also want to expand their salon. In general, this project seeks to expand all of their services and allow them to do more engagement activities with customers, licensed professionals, and youth. Interior and exterior were listed by the applicant as priority repairs. | \$ 24,225.50 | Small Round II A | | Withdrawal due to zoning issue |
| 1 17 | Dog-E-Stylez Grooming Salon, LLC | 1944 W 47th St | Renovations to pet store and grooming salon and development of adjacent dog park. | \$ 55,900.00 | Small Round II B | | Terminated due to unresponsiveness and missed deadlines |
| 1 16 | Garifuna Flava Caribbean Restaurant | 2516 - 18 W. 63rd St. | Expand kitchen and reconfigure interior to accommodate demand for restaurant as well as catering business, update façade, ADA compliance, parking lot, fencing, and a new security system | \$ 212,500.00 | | PRE-DEVELOPMENT | |
| I IN | Inner-City Muslim Action Network (IMAN) | 1207-11 W 63rd St | In process of purchasing the building. Will own by Spring 2018. Part of The Healthy Marketplace at 63rd and Racine initiative. Purchase and renovate a vacant building to turn it into the ideal corner store for IMAN's 42 partner corner stores. It is to be connected to the broader 63rd Street Corridor project. | \$ 250,000.00 | | PRE-DEVELOPMENT | |
| 16 | Taqueria Maravatio Inc | 2625 W. 59th St. | Buildout for relocation and expansion of existing Mexican restaurant. | \$ 186,387.50 | Small Round III | PRE-DEVELOPMENT | |
| 16 | Verity Investments, LLC - Series | 6239 S Ashland Ave | Buildout for new tenant: "Haute Brats," a social enterprise that will serving takeout American classics and provide workforce development training in conjunction with local organizations. | \$ 149,828.25 | | PRE-DEVELOPMENT | |
| 16 | Englewood Branded Inc | 1546 W. 63rd St. | Renovations to existing neighborhood-centric screen printing shop. The renovations will allow them to improve the retail area and the screen printing training area. | \$ 162,500.00 | | PRE-DEVELOPMENT | |
| 16 | Teatro Tariakuri (Dance Theater & Performance Arts) | 3117 W. 63rd St. | Exterior renovations (façade, storefront and roofing) to an existing dance theatre company that provides services to children and adults. They offer classes in English and Spanish. | \$ 35,750.00 | | NDER CONSTRUCTIO | N |
| | Development Corp. | 7861 S. Halsted St. | Renovations to six (6) unit commercial property to fill three (3) vacant units and to update the façade. | \$ 50,000.00 | Small Round III | PRE-DEVELOPMENT | |
| 17 | <u> </u> | 7721 S. Ashland Ave | Commercial Kitchen / Urban Farming | \$ 1,000,000.00 | Large Round II | PRE-DEVELOPMENT | |
| 1 17 | RH Sneed's Hardware & Maintenance LLC | 1650 W. 79th St. | Interior and exterior renovations for a longstanding, minority-owned, independent hardware store. | \$ 23,075.00 | Small Round III | PRE-DEVELOPMENT | |

| | _ | _ | _ | 1 | | ı | |
|----|------------------------------------------------------------------------------|----------------------------------|---------------------------------------------------------------------------------------------------------------------------------------------------------------------------------------------------------------------------------------------------------------------------------------------------------------------------------------------------------------------------------------------|----|--------------|------------------|-----------------|
| 17 | BJ's on 79th Inc., dba BJ's Market & Bakery | 1156 W 79th St | Renovations and updates to a longstanding neighborhood eatery. | \$ | 77,805.00 | | PRE-DEVELOPMENT |
| 17 | The Build Brothers | 2612 W. 71st St. | Buildout for a new office space for engineering and construction company including a technical training center. They will offer training to 14-21 year olds for technical programs such as AutoCad and Micro-Station. | \$ | 250,000.00 | | PRE-DEVELOPMENT |
| 18 | Coalition for the Remembrance of Elijah Muhammad Inc. | 2433 W. 71st St. | Renovations of existing TV broadcast studio to add radio and web-based services. C.O.R.E.'s programming is intended to help with outreach center serving local residents and the surrounding community. | \$ | 138,831.50 | | PRE-DEVELOPMENT |
| 18 | AGB Investigative Services, Inc. | 2445 W. 71st St. | Redvelopment of property to accommodate professional office for a full service security firm. | \$ | 83,074.50 | Small Round III | PRE-DEVELOPMENT |
| 18 | The Honeycomb | 2547 W. 71st St. | Renovate property to re-open neighborhood sportsbar that was shut down to a fire in 2012 | \$ | 32,500.00 | Small Round I | PRE-DEVELOPMENT |
| 20 | Dust Em Clean Maintenance | 634 E 61st St | Redevelopment of multi-unit commercial building owned and occupied by an existing janitorial and site maintenance company along with new retail tenants. | \$ | 250,000.00 | Small Round II B | PRE-DEVELOPMENT |
| 20 | Definition Theater Company | 6551 S Cottage Grove Ave | Theater | \$ | 1,600,000.00 | Large Round II | PRE-DEVELOPMENT |
| 20 | Laine's Bake Shop, LLC dba Laine's Bake Shop | 6437 - 39 S Cottage Grove Ave | This new location will replace existing facility and serve all of the business's needs: retail/café, office, demo/class area, and production facility. This will increase the bakery's capacity and provide a new commissary that will provide product to new Pullman retail location. Hiring practices designed to hire local employees that have previously struggled to find employment. | \$ | 225,413.50 | | PRE-DEVELOPMENT |
| 20 | POAH Woodlawn Station Master Tenant, LLC | 804 - 820 E. 63rd St. | This project will help POAH increase their budget for tenant improvements for the following new tenants: Brown Sugar Bakery, UPS and Blue Lotus Yoga. The tenants will have less buildout required of them byway of this assistance. | \$ | 125,000.00 | | PRE-DEVELOPMENT |
| 20 | St. Edmund's Redevelopment Corporation | 201-07 E 61st St | New construction of an office building for an established CDC that serves the Washington Park and Woodlawn communities. | \$ | 250,000.00 | | PRE-DEVELOPMENT |
| 20 | Sunshine Gospel Ministries | 360-76 E. 61st St. | Office Space / Business Incubator | \$ | 1,875,000.00 | Large Round I | PRE-DEVELOPMENT |
| 20 | SYTE Corporation | 6793 S. South Chicago Ave. | Office | \$ | 2,108,928.00 | Large Round I | PRE-DEVELOPMENT |
| 20 | Third Baptist Church of Chicago / Heritage Community Development Corporation | 1509 W. 47th St. | Acquisition and buildout for a start-up family-oriented diner offer an "American breakfast." They will collaborate with nearby culinary schools to offer workforce training opportunities. | \$ | 250,000.00 | | PRE-DEVELOPMENT |
| 20 | Wagging Swag Pet Salon | 820 E. 63rd St. | Buildout of a commercial unit in Woodlawn Station for an upscale dog, cat, and general pet grooming salon. Will provide dog walking and doggy daycare services as well. | \$ | 114,238.80 | | PRE-DEVELOPMENT |
| 20 | YWCA Metropolitan Chicago | 6600 S. Cottage Grove. | Expansion for a long standing social services center who is adding a small business incubator and technology training center. | \$ | 131,971.80 | Small Round III | PRE-DEVELOPMENT |
| 20 | Shakespear Rose Culinary Kitchen, LLC | 6246 S. St Lawrence Ave. | Rehab of a commercial space to accommodate a commercial kitchen to incubate food-based businesses. Will offer cooking classes, host events and pop-up restaurants. | \$ | 89,700.00 | | PRE-DEVELOPMENT |

| 20 | M Lounge | 69 East Garfield Blvd. | Buildout/creation of an upscale boutique restaurant called Cleo's and a private event space called M7. M Lounge owns and operates two similar lounges in the South Loop. | \$ 235,300.00 | Small Round III | UNDER CONSTRUCTION | |
|------|------------------------------------------------------------------------------------------------------------------------|--------------------------|-------------------------------------------------------------------------------------------------------------------------------------------------------------------------------------------------------------------------------------------------|------------------|------------------|-----------------------|---------------------------------------------------|
| 20 | Ain't She Sweet Café, LLC | 6253 S Cottage Grove Ave | Open the Chicago-born café's 3rd location in the Woodlawn Station development project. Will provide an alternative to fast food/fried food options in Woodlawn with wifi available to diners and catering and venue rental services. | \$ 69,550.00 | Small Round II A | | Withdrew due to gun violence at proposed location |
| 1 71 | 87 Ashland, LLC dba Beverly Food Market | 8636 S. Ashland Ave. | Building renovations for a start-up grocery store that includes a deli and take- out foods space. The food market occupies a former Walgreens location. | \$ 250,000.00 | | PRE-DEVELOPMENT | |
| 21 | MZZ.Tish's Personal Touch Salon | 8602 S. Racine Ave. | Renovations to an existing beauty salon. | \$ 18,248.75 | Small Round III | PRE-DEVELOPMENT | |
| 21 | Nortom Public Accounting & Auditing Company | 1514 W. 87th St. | Buildout for a start-up accounting services and insurance brokerage firm. | \$ 21,710.00 | Small Round III | PRE-DEVELOPMENT | |
| 21 | The Endeleo Institute, Inc. | 325 W. 95th St. | Acquire, renovate, and transform the vacant property into a sit-down retail coffee shop, Café Du Bois. The project will be developed and managed by The Endeleo Institute who will seek a local resident to manage and operate the coffee shop. | \$ 250,000.00 | | PRE-DEVELOPMENT | |
| 21 | Tom's Pancake House, Back of the Yards LLC | 1500 W. 95th St. | Commercial kitchen and banquet hall renovations for an existing community-oriented banquet facility affiliated with Third Baptist Church of Chicago. | \$ 150,000.00 | | PRE-DEVELOPMENT | |
| 21 | Ivory Dental Specialists | 8344 S. Halsted St. | purchase property (RE contract and loan approval provided) and construct second location of dental practice | \$ 200,000.00 | Small Round I | UNDER CONSTRUCTION | |
| 22 | El Pollo Bravo | 4105 W. 26th St. | Purchase and buildout to re-open a chicken restaurant (specializing in flame grilled chicken). This project will allow Pollo Bravo to remain on the same block they were formerly operating on. | \$ 161,525.00 | | PRE-DEVELOPMENT | |
| 22 | Floreria La Orquidea | 2458 S. Millard Ave. | Acquisition and buildout for relocation and expansion of existing floral arrangement business. | \$ 243,750.00 | Small Round III | PRE-DEVELOPMENT | |
| 22 | FoodHero L3C | 3525 W. 26th St. | Buildout for a shared commercial kitchen with culinary and business training programs. Food Hero is an existing organization that offers certified courses in restaurant management, food mfg, food safety, etc. | 162,500.00 | | PRE-DEVELOPMENT | |
| 22 | Gomez Restaurant LLC dba Don Pepe | 3614 W. 26th St. | Expansion of the restaurant to provide opportunities to feature local LatinX-themed artwork. Don Pepe will work with local artists to showcase their work. The project will add new capacity with a new exhaust hood and walkin freezer. | \$ 35,999.60 | | PRE-DEVELOPMENT | |
| 22 | JM & AM Corporation dba Restaurant Y Taqueria La Justicia | 3901 W 26th St | Exterior and interior renovattions to a long-standing family-owned Mexican restaurant. | \$ 76,700.00 | | PRE-DEVELOPMENT | |
| 22 | Little Village 26 Street Area Chamber of Commerce, Inc., dba Little Village Chamber of Commerce (XQuina Cafe) | 3534 W 26th St | Rehab of vacant multi-unit building for a new community café on groundfloor with an office incubator and training space on the top floor operated by the Little Village Chamber of Commerce. | \$ 250,000.00 | | PRE-DEVELOPMENT | |
| 22 | Martinez Funeral Home, Inc. | 2534 S. Pulaski Rd. | Interior and exterior renovations to independently owned, LatinX funeral home. | \$ 114,400.00 | Small Round III | PRE-DEVELOPMENT | |
| 22 | Small Time Inc dba Jacaranda Ba | 3608 W. 26th St. | Beautification of the space for a neighborhood tavern and lounge. Project will include the addition of a back patio, too. | \$ 83,850.00 | Small Round III | PRE-DEVELOPMENT | |

| 22 | Leon Restaurant, Inc. dba Nuevo Leon Restaurant | 3657 W 26th St | As the ownership is transferring from multiple family members to Laura, she is reinvesting and updating the restaurant. She will redevelop their customer parking lot and renovate the façade facing 26th St as well as their sign. | 98,995.00 | Small Round II A | | Terminated due to unresponsiveness and missed deadlines |
|----|----------------------------------------------------------------|-------------------------|--------------------------------------------------------------------------------------------------------------------------------------------------------------------------------------------------------------------------------------------------------------------------------------------------------------------------------------------------------------------------------------------------------------------------------|--------------------|------------------|-----------------------|---------------------------------------------------------|
| 22 | Enlace Chicago | 2759 S. Harding Ave. | Office Space / Business Incubator | \$ 550,000.00 | Large Round I | UNDER CONSTRUCTION | |
| 22 | Moreno's Discount Liquors dba Osito's Tap | 2553 S Ridgeway Ave | Buildout for their taproom concept. Covert 1,000 SF first floor storefront into a tavern. Interior design work with updates to structure and MEP per code and accessibility requirements. | \$ 162,500.00 | Small Round II A | UNDER CONSTRUCTION | |
| 22 | Tropical Optical Company | 3624 W 26th St | Exterior and interior renovations for a full service optical office. | \$ 156,000.00 | Small Round II B | UNDER CONSTRUCTION | |
| 22 | Panaderia Coral, Inc. | 3807 W. 26th St. | Interior renovations to increase capacity for lonstanding neighborhood bakery that has been serving the community since 1980. | \$ 95,230.70 | Small Round III | | Withdrew due to project scope issues. |
| 23 | WM Initiatives, LLC dba WINGS | 3513 W 63rd St | Open up a new resale store focusing on clothing and housewares serving the Southwest Side. The profits from resale stores (this would be the 4th) service 25% of the organization's budget which provides services to victims of domestic violence. The retail space would be developed under WINGS housing/domestic violence facility which they owned and developed in coordination with Greater Southwest Dev Corporation. | 150,000.00 | Small Round II A | PRE-DEVELOPMENT | |
| 24 | Karla's Kitchen of Chicago | 801 S. Pulaski | Buildout for soul food restaurant. | \$ 200,000.00 | Small Round I | PRE-DEVELOPMENT | |
| 24 | Acuario Piscis Inc dba Acquario Piscis Pet Store & Grooming | 3040 W. Cermak Rd. | Interior and exterior renovations (including façade enhancement) for the existing pet store and grooming salon. Locally and family-owned business that sells pet supplies, reptiles, birds, rodents, and fish. | \$ 47,898.50 | | PRE-DEVELOPMENT | |
| 24 | Del-Kar Pharmacy, Inc. | 3726 W 16th St | Del-Kar has been in the community since 1960 and is ready for a face lift to modernize the space. In addition to replacing the roof, it will install new floors, lighting, windows and update restrooms. Del-Kar plans to expand and reconfigure its retail offerings thereafter to include more health/wellness items and more nutritional supplements. Also, new food items as healthy food options are lacking in the area. | \$ 102,375.00 | Small Round II A | PRE-DEVELOPMENT | |
| 24 | Duwell Fish #2 dba Duwell Fish Company | 617 S. Pulaski Rd. | Existing fish retailer renovating their parking lot and building out space for an outdoor farmer's market. A 50-year old family-owned company. | \$ 80,207.69 | Small Round III | PRE-DEVELOPMENT | |
| 24 | Lawndale Christian Development Center | 3804 W. 16th St. | Restaurant buildout in King Legacy Apartment bldg for Turkey Chop who has signed a LOI | \$ 20,250.00 | Small Round I | PRE-DEVELOPMENT | |
| 24 | Street Vendors Association of Chicago dba Vendors Kitchen | 3654 W. 16th St. | Building purchase and commercial kitchen expansion for an existing Mexican street vendor cooperative. | \$ 110,000.00 | | PRE-DEVELOPMENT | |
| 24 | The Boyce Group | 3452-58 W. 16th St. | Buildout for a multi-tenant commercial building that will house staffing agency and start-up barbeque themed sports bar. | \$ 138,450.00 | Small Round III | PRE-DEVELOPMENT | |
| 24 | Ma Dear's Down Home Kitchen | 2136 S. Pulaski Rd. | Expansion of existing small restaurant into larger sit down soul food restaurant (using adjacent space) that can accommodate 70-100 seats | \$ 39,000.00 | | | Withdrew due to lack of follow through |
| 24 | Pretty Dapper, P.C. | 3810 W 16th St | Applicant wants to open a second day spa at the MLK complex, which as received city funding in the past. Work items include HVAC, plumbing, and others. | \$ 32,955.00 | Small Round II A | | Withdrew due to scofflaw issues |
| 24 | Homan Grown | 1554 S. Trumbull Avenue | Construction of perennial nursery that will wholesale perennial plants for local contractors and landscapers. Will train and hire new employees. | \$ 45,737.25 | Small Round I | UNDER CONSTRUCTION | |
| 24 | Leamington Foods | 3250 W. Roosevelt Rd. | Grocer | \$ 1,547,484.71 | Large Round I | UNDER CONSTRUCTION | |
| 24 | North Lawndale Employment Network | 1111 S HOMAN | Mixed-use / Retail / Café | \$ 2,500,000.00 | Large Round II | UNDER CONSTRUCTION | |

| 24 | Cinemas Entertainment, LLC | 3300 W. Roosevelt Rd. | Build out of sit-down dining area and gaming center within movie theater serving the North Lawndale community. | \$ 249,775.00 | Small Round II B | | Withdrew due to business issues |
|----|-----------------------------------------------------------|------------------------|-----------------------------------------------------------------------------------------------------------------------------------------------------------------------------------------------------------------------------------------------------------------------|--------------------|------------------|-----------------------|---------------------------------------------------------|
| 24 | Skyler Dees Catering Company | 3806 W. 16th St. | Buildout of 1,250 SF of commercial space for catering company that will be located in MLK Legacy Apartment complex. | \$ 52,695.50 | | | Withdrew due to personal issues |
| 26 | PMJ Enterprises, Inc. | 4122 W. Grand Ave. | Façade repairs for a general contracting company's professional office. | \$ 145,662.40 | Small Round III | PRE-DEVELOPMENT | |
| 26 | Rincon Family Services | 3942 W. North Ave. | Buildout for a technology training center extension of a family support center. | \$ 237,250.00 | Small Round III | PRE-DEVELOPMENT | |
| 27 | ESPO Group | 2800 W. Madison Street | Acquire and gut rehab property for California Smoke House, replacing Wallace's Catfish Corner. | \$ 150,000.00 | Small Round I | PRE-DEVELOPMENT | |
| 27 | DragonFLY Gallery and Creative Spaces | 2436 W. Madison St. | Acquisition and buildout for an art gallery and studio that will also offer classes and programming for local high school students. | \$ 98,325.00 | Small Round III | PRE-DEVELOPMENT | |
| 27 | Herban Produce | 2858 W. Van Buren St. | Expansion for existing urban farm and buildout of adjacent commercial storefront for an associated events space. | \$ 150,751.25 | Small Round III | PRE-DEVELOPMENT | |
| 27 | JAM Enterprise of Illinois (Etcetera) | 2674 W Madison St | Comprehensive redevelopment for a start-up sports bar that will be multi- level serving the East Garfield Park community. They have architectural drawings to accommodate up to 200 patrons. | \$ 250,000.00 | Small Round II A | PRE-DEVELOPMENT | |
| 27 | West Humboldt Park Family & Community Development Council | 3620 W. Chicago Ave. | Renovations for a nerighorhood CDC focused on business development and commercial corridor enhancements. | \$ 120,282.50 | | PRE-DEVELOPMENT | |
| 27 | 345 Art Gallery LLC | 345 N. Kedzie Ave. | Purchase of two (2) adjacent lots; excavation and clean up, new concrete foundation, building addition, electrical, HVAC, fencing, architectural design work, landscaping for Performing & Visual Arts venue that runs classes, exhibits, and provides meeting space. | \$ 40,000.00 | Small Round I | UNDER CONSTRUCTION | |
| 27 | Madland Industries, LLC | 328 N. Albany Ave | Commercial / Café | \$ 660,000.00 | Large Round II | UNDER CONSTRUCTION | |
| 28 | Head Quarters, Inc. dba Head Quarters Barber Academy | 5131 W Madison St | Want to provide skills training for community members. Project is partially focused on correcting building code violations. | \$ 112,515.00 | Small Round II A | PRE-DEVELOPMENT | |
| 28 | Ogden Commons | 2632-2646 West Ogden | Restaurants / Office Space | \$ 2,500,000.00 | Large Round II | PRE-DEVELOPMENT | |
| 28 | Spirit & Soul Catering | 5141 W. Madison St. | Buildout for a start-up southern style restaurant and catering operation. | \$ 41,925.00 | Small Round III | PRE-DEVELOPMENT | |
| 28 | West Austin Development Center | 4920 W. Madison St. | renovate 1000 SF of 3-story property occupied by childacare facility to be a theater - West Austin Cultural Theater - used for a variety of programming and conduct other renovations for social service/teacher training and child care programming | \$ 125,000.00 | Small Round I | | Terminated due to unresponsiveness and missed deadlines |
| 28 | Wincorp Ventures | 2838 W. Roosevelt Rd. | Conversion of existing convenience store into small grocery with healthier food options. | \$ 159,217.50 | Small Round III | PRE-DEVELOPMENT | |
| 29 | Ted & Jacquie's, Inc. dba Ted's Place | 5813 W Madison St | Renovations and updates to longstanding community tavern. | \$ 20,800.00 | Small Round II B | COMPLETED | |
| 29 | The Kehrein Center for the Arts | 5608 W. Washington | Theater | \$ 1,000,000.00 | Large Round I | COMPLETED | |
| 29 | | 5752-56 W Chicago Ave | Renovations and updates to established and family-owned barbecue restaurant. | \$ 124,408.05 | | PRE-DEVELOPMENT | |
| 29 | Avenue Dogs | 5845 W. Chicago Ave. | Buildout of vacant office space for a new Vienna beef hot dog stand. Applicant will also renovate the adjacent vacant lot to build an outdoor patio for seating during warmer months. | 51,350.00 | Small Round III | PRE-DEVELOPMENT | |
| 29 | Melvina Arts, LLC dba Melvina Masterminds STEAM Center | 6114 W. North Ave. | Buildout for a new community focused STEAM center, led by comedian and Chicago native Hannibal Burress, that will include a venue for performing arts programming. | \$ 250,000.00 | | PRE-DEVELOPMENT | |

| | | | 1 | | | | |
|----|---------------------------------------------------|----------------------------|-------------------------------------------------------------------------------------------------------------------------------------------------------------------------------------------------------------------------------------------------------------------------------|------------------|------------------|-----------------------|---------------------------------------------------|
| 29 | Mosaic Wellness and Beauty Bar | 5658 - 60 W. Madison St. | Buildout for start-up full service salon including wellness services. | \$ 48,750.00 | Small Round III | PRE-DEVELOPMENT | |
| 29 | The Lighthouse Café LLC | 524 S. Laramie Ave. | Buildout for start-up neighborhood coffee shop. | \$ 29,425.50 | Small Round III | PRE-DEVELOPMENT | |
| 29 | Uncle Remus Restaurant, Inc. | 5611 W. Madison St. | Rehabilitation of the commercial portion of the building (interior) to repair sinking floors and improve functionality; façade improvements, new roofing, and fencing. Goal is to make this location resemble the more modern 47 th St location. | \$ 50,000.00 | Small Round I | PRE-DEVELOPMENT | |
| 29 | Chubby's Char House | 5963 W Madison St | Build out for a start-up restaurant that will hire and train ex-offenders. | \$ 130,325.00 | Small Round II B | UNDER CONSTRUCTION | |
| 29 | MacArthurs | 5412 W. Madison Street | Fix the roof of West Side staple MacArthurs. | \$ 40,000.00 | Small Round I | ******** | Withdrew due to business issues |
| 29 | | 5904 W. Madison St. | renovate storefront space and facade for a start-up sweet shop, wants to build out space for people to work and congregate a la neighborhood Starbucks | \$ 94,575.00 | Small Round I | | Withdrew due to medical issues |
| 34 | Primestor 119, LLC., dba Marshfield Plaza | 11700 S Marshfield Ave | Rehabbing space for new tenants. | \$ 213,538.50 | Small Round II A | COMPLETED | |
| 34 | Cynthia's Gumbo Express, Inc. | 10333 S Halsted St | Leasing and renovating a space at Acorn Plaza for their 4-year-old restaurant and catering business. | \$ 68,250.00 | Small Round II A | | Withdrew due to business decision. |
| 34 | Love Dental | 11139 S. Halsted St. | Renovations to a parking lot for a general dental office. | \$ 25,350.00 | Small Round III | PRE-DEVELOPMENT | |
| 34 | Far South CDC | 9951 S. Halsted St. | Renovations to office space to help Far South CDC increase its office capacity, providing space for 18 – 25 employees. | \$ 49,510.00 | Small Round III | PRE-DEVELOPMENT | |
| 34 | Gatling's Chapel, Inc. | 10223-10227 S. Halsted St. | Buildout for a state of the art events center affiliated with nearby Gatling's Chapel to support and grow the 30-year old business. | \$ 250,000.00 | Small Round III | PRE-DEVELOPMENT | |
| 34 | Halsted Memorial Chapels | 12345 S. Halsted St. | Interior and exterior renovations to convert a former bowling alley into a new funeral home offering affordable services to the community. | \$ 250,000.00 | Small Round III | PRE-DEVELOPMENT | |
| 34 | LeKula Café | 645 - 53 W 119th St | Open a start-up Western Europen café themed bar/lounge/restaurant with 2 stories and ample parking. Restaurant will feature blues and jazz music. Majority of sales will come from alcoholic drinks and it will cater to 30+ crowd. | \$ 200,000.00 | Small Round II A | PRE-DEVELOPMENT | |
| 34 | LSE Enterprises, Inc., dba Larry's Barber College | 10456 S Halsted St | Purchase and rehab to longstanding barber shop and college. | \$ 156,000.00 | Small Round II B | PRE-DEVELOPMENT | |
| 34 | Mohan Holdings, Inc. dba Hoagie Kingz | 10314 s halsted st | Tenant buildout for new sandwich shop specializing in hoagies, steak sandwiches, gyros, wings, Italian beefs, etc. The applicant owns and operates a Beggars Pizza in the same retail strip. | \$ 36,985.00 | | PRE-DEVELOPMENT | |
| 34 | Smokey Zo's LLC | 11641 S. Halsted Ave. | Buildout for a start-up wife-and-husband-owned barbecue restaurant. | \$ 53,250.00 | Small Round III | PRE-DEVELOPMENT | |
| 34 | Ambassador Floral | 11045 S. Halsted St. | Purchase and rehab property and add a garden center to an existing floral business. | \$ 200,000.00 | Small Round I | | Withdrew due to family issues and landlord issues |
| 34 | Creators By Nature Arts Center | 149 West 111th Street | Purchase and build out 4200 SF for an art gallery, artist loft, and theater space. | \$ 48,880.00 | | TERMINATED | Withdrew due to site control issues |
| 34 | Damenzo's Pizza | 11226 S. Halsted | roofing, fencing, signage and black top paving for pizza restaurant | \$ 40,000.00 | Small Round I | | Withdrew due to lack of follow through |
| 36 | Garcia's Svcs, Inc. | 5134 W Grand Ave | 5-year lease effective January 1 2018. Expand the business into a larger location with a storefront. Electrical work, plumbing work, excavation, masonry, renovation, higher ceiling, and furnace system. New location will allow applicant to have an in-house legal expert. | \$ 68,250.00 | | PRE-DEVELOPMENT | |

| 37 | Brown Sugar Bakery | 4800 W. Chicago Avenue | Rehab of commercial space at Chicago/Cicero @ The Austin Wellness Center for expansion of existing bakery. | \$ 110,000.00 | Small Round I | PRE-DEVELOPMENT | |
|----|-----------------------------------------|-------------------------|--------------------------------------------------------------------------------------------------------------------------------------------------------------------------------------------------------------------------|------------------|------------------|-----------------|---------------------------------------------------------------------|
| 37 | Detongress Grayer | 5449 W. Division St. | Buildout for a start-up fresh meat and vegetables store. | \$ 79,300.00 | Small Round III | | Unresponsive - may terminate Seeking help from local partners |
| 37 | Sky-Light Carpentry Services | 5420 W. Division St. | Build out for a new shared office space serving small businesses in the finance, insurance and real estate industries. | \$ 152,327.50 | Small Round II B | PRE-DEVELOPMENT | |
| 37 | Stone Community Development Corporation | 4932-36 W. Chicago Ave. | Renovations of multi-tenant commercial space for professional office space, a community center operated by Stone Community CDC, and a new gourmet popcorn retailer. | \$ 250,000.00 | | PRE-DEVELOPMENT | |
| 37 | TheJumperStore.com Inc | 5315 W. Lake St. | Existing party rental company looking to open a new location within one of the markets where a lot of their existing clientele are. This new location will help them expand their business. | \$ 187,200.00 | Small Round III | | Unresponsive - may terminate Seeking help from local partners |
| 37 | Windy City Mushroom, LLC | 4514 W. North Ave. | Complete renovations including façade and mechanicals for a new mushroom growing facility. Windy City Mushroom will sell to local restaurants and retailers and will also donate extra mushrooms to local food pantries. | \$ 250,000.00 | Small Round III | PRE-DEVELOPMENT | |



DEPARTMENT OF PLANNING AND DEVELOPMENT CITY OF CHICAGO

MEMORANDUM

To: The Honorable Pat Dowell

Chairman, Committee on the Budget and Government Operations

From: Maurice D. Cox

Commissioner

Department of Planning and Development

CC: Tiffany Sostrin

Mayor's Office of Intergovernmental Affairs

Date: November 12, 2019

Re: Request for Information from Annual Appropriation Committee Hearing

ID#: 54-22 Demolition

The attached information is in response to questions posed at our department's hearing on November 7, 2019 to discuss the proposed 2020 budget.

Alderman Dowell asked for DPD to request demolition list from DOB.

DPD has forwarded the request to the Department of Buildings, which maintains the data.

As always, please let me know if you have any further questions.



DEPARTMENT OF PLANNING AND DEVELOPMENT CITY OF CHICAGO

MEMORANDUM

To: The Honorable Pat Dowell

Chairman, Committee on the Budget and Government Operations

From: Maurice D. Cox

Commissioner, Department of Planning and Development

CC: Tiffany Sostrin

Mayor's Office of Intergovernmental Affairs

Date:

November 21, 2019

Re: Request for Information from Annual Appropriation Committee Hearing

ID#: 54-23 Request

The attached information is in response to questions posed at our department's hearing on November 7, 2019 to discuss the proposed 2020 budget and in a separate memo dated November 19, 2019.

Alderman Brendan Reilly asked for a Request for Information on number of identified items.

The responses to the request for information items can be found in the attached documents.

As always, please let me know if you have any further questions.

• Changes in headcount projected for 2020

DPD Response:

From 166 to 174 (a net increase of 8 positions)

• Number of funded vacancies and breakdown for 2020

DPD Response:

Please see attached list of vacancies.

• Number of vacancies being cut – what positions (job titles) are being eliminated?

DPD Response:

Two (2) vacancies are being eliminated from our Corporate budget:

- o Executive Secretary II
- o Executive Administrative Assistant I
- Number of non-union employees to receive salary increases in 2020 budget

DPD Response:

DPD has 33 non-union staff in graded titles who are scheduled for a salary increases in 2020.

DPD has zero non-union special rate staff who will receive an unscheduled salary increase in 2020.

Description of outsourced services projected for 2020

DPD Response:

DPD is not planning to outsource any services in 2020.

List of savings and cost-efficiencies due to zero-based budgeting

DPD Response:

As part zero-based budgeting, within our personnel accounts, DPD eliminated 2 vacancies from our Corporate Budget:

- Executive Secretary IIExecutive Administrative Assistant I

As part zero-based budgeting, within our non-personnel accounts, DPD reduced funding for the following operating accounts:

Fund: 0100 (Corporate)/Operating Accounts

| Account | Account Description | 2019 | 2020 | Savings |
|---------|---------------------------------------------------------------------------------|----------|----------|----------|
| 0143 | Court Reporting | \$71,395 | \$68,195 | \$3,200 |
| 0152 | Advertising | \$41,045 | \$36,195 | \$4,850 |
| 0348 | Books and Related Material | \$2,948 | \$2,205 | \$743 |
| 9438 | Graphics/For Services Provided by the Dept. of Asset and Information Management | \$86,250 | \$30,000 | \$56,250 |
| | | | Total | \$65,043 |

CURRENT 2020 RECOMMENDED VACANCIES

10/17/2019

DEPARTMENT: **DEPARTMENT OF PLANNING**

| DEPT | FUND | DIV | SECT | SUB- SECTION | SCH | GRADE | UNION | TITLE | TITLE DESCRIPTION | # | SALARY | SALARY TYPE |
|------|------|------|------|-----------------|-----|-------|-------|-------|---------------------------------------------------|---|------------|----------------|
| 054 | 0100 | 2005 | 3035 | 4002 | ВХ | 12 | N | 0323 | Administrative Assistant III - Excluded | 1 | 44,604.00 | Annual |
| 054 | 0100 | 2005 | 3041 | 4027 | ВХ | 17 | N | 3092 | Program Director | 1 | 70,272.00 | Annual |
| 054 | 0100 | 2005 | 3088 | 4029 | В | 12 | Υ | 1295 | Zoning Plan Examiner | 1 | 51,732.00 | Annual |
| 054 | 0100 | 2005 | 3088 | 4029 | GY | 7 | N | 1405 | City Planner V | 1 | 64,320.00 | Annual |
| 054 | 0100 | 2005 | 3088 | 4029 | ВХ | 15 | N | 1912 | Project Coordinator | 1 | 58,968.00 | Annual |
| 054 | 0100 | 2005 | 3089 | 4036 | GY | 7 | N | 1405 | City Planner V | 1 | 64,320.00 | Annual |
| 054 | 0100 | 2005 | 3089 | 4036 | 1 | 0 | N | 9679 | Deputy Commissioner | 1 | 117,984.00 | Annual |
| 054 | 0100 | 2005 | 3089 | 4037 | G | 6 | Υ | 5402 | Architect II | 1 | 67,524.00 | Annual |
| 054 | 0B21 | 2005 | 3041 | 4017 | GY | 9 | N | 1437 | Financial Planning Analyst - Excluded | 2 | 75,408.00 | Annual |
| 054 | 0B21 | 2005 | 3041 | 4039 | 3 | 0 | N | 0313 | Assistant Commissioner | 1 | 100,620.00 | Annual |
| 054 | 0B21 | 2005 | 3089 | 4036 | GY | 7 | N | 1405 | City Planner V | 7 | 64,320.00 | Annual |
| 054 | 0B41 | 2005 | 3041 | 4039 | ВХ | 16 | N | 1984 | Coordinator of Econ. Dev. I - Planning & Develop. | 1 | 64,704.00 | Annual |
| 054 | 0J46 | 2505 | 3505 | 0 | В | 12 | Υ | 0184 | Accounting Technician III | 1 | 51,732.00 | Annual |

TOTAL VACANCIES

20